

KwaZulu-Natal Province KwaZulu-Natal Province Isifundazwe saKwaZulu-Natali

Provincial Gazette • Provinsiale Koerant • Igazethi Yesifundazwe

(Registered at the post office as a newspaper) • (As 'n nuusblad by die poskantoor geregistreer) (Irejistiwee njengephephandaba eposihhovisi)

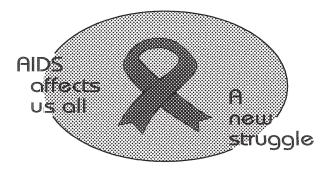
PIETERMARITZBURG

Vol. 11

15 JUNE 2017 15 JUNIE 2017 15 KUNHLANGULANA 2017 No. 1838

Part 1 of 3

We all have the power to prevent AIDS



Prevention is the cure

AIDS HEWUNE

0800 012 322

DEPARTMENT OF HEALTH

N.B. The Government Printing Works will not be held responsible for the quality of "Hard Copies" or "Electronic Files" submitted for publication purposes





IMPORTANT NOTICE:

THE GOVERNMENT PRINTING WORKS WILL NOT BE HELD RESPONSIBLE FOR ANY ERRORS THAT MIGHT OCCUR DUE TO THE SUBMISSION OF INCOMPLETE / INCORRECT / ILLEGIBLE COPY.

No future queries will be handled in connection with the above.

CONTENTS

		Gazette	Page
		No.	No.
	PROVINCIAL NOTICES • PROVINSIALE KENNISGEWINGS		
59	Local Government: Municipal Property Rates Act, 2004: Ubuhlebezwe Municipality Property Rates By-laws 2017/2018	1838	11
31	Road Carrier Permits: KwaZulu-Natal	1838	27
	MUNICIPAL NOTICES • MUNISIPALE KENNISGEWINGS		
55	Local Government: Municipal Property Rates Act, 2004: Resolution levying property raltes for the Financial Y 1 July 2017 to 30 June 2018	ear 1838	276
56	Local Government: Municipal Property Rates Act (6/2004): Resolution levying property rates for the financial year 1 July 2016 to 30 June 2018	1838	313
57	Local Government Municipal Property Rates Act (6/2004): Public notice calling for inspection of third supplementary valuation roll with Reference to the Valuation Roll 2015-2019 and Lodging of Objections	1838	340
58	Local Government: Municipal Property Rates Act (6/2004): Notification in terms of section 14 (2) of the Act	1838	341

Closing times for ORDINARY WEEKLY KWAZULU-NATAL PROVINCIAL GAZETTE

The closing time is **15:00** sharp on the following days:

- 28 December, Wednesday, for the issue of Thursday 05 January 2017
- 05 January, Thursday, for the issue of Thursday 12 January 2017
- 12 January, Thursday, for the issue of Thursday 19 January 2017
- 19 January, Thursday, for the issue of Thursday 26 January 2017
- 26 January, Thursday, for the issue of Thursday 02 February 2017
- 02 February, Thursday, for the issue of Thursday 09 February 2017
- 09 February, Thursday, for the issue of Thursday 16 February 2017
- 16 February, Thursday, for the issue of Thursday 23 February 2017
- 23 February, Thursday, for the issue of Thursday 02 March 2017
- 02 March, Thursday, for the issue of Thursday 09 March 2017
- 09 March, Thursday, for the issue of Thursday 16 March 2017
- 15 March, Wednesday, for the issue of Thursday 23 March 2017
- 23 March, Thursday, for the issue of Thursday 30 March 2017
- 30 March, Thursday, for the issue of Thursday 06 April 2017
- 06 April, Thursday, for the issue of Thursday 13 April 2017
- 11 April, Tuesday, for the issue of Thursday 20 April 2017
- 20 April, Thursday, for the issue of Thursday 27 April 2017
- 25 April, Tuesday, for the issue of Thursday 04 May 2017
- 04 May, Thursday, for the issue of Thursday 11 May 2017
- 11 May, Thursday, for the issue of Thursday 18 May 2017
- 18 May, Thursday, for the issue of Thursday 25 May 2017
- 25 May, Thursday, for the issue of Thursday 01 June 2017
- 01 June, Thursday, for the issue of Thursday 08 June 2017
- 08 June, Thursday, for the issue of Thursday 15 June 2017
- 14 June, Wednesday, for the issue of Thursday 22 June 2017
- 22 June, Thursday, for the issue of Thursday 29 June 2017
- 29 June, Thursday, for the issue of Thursday 06 July 2017
- 06 July, Thursday, for the issue of Thursday 13 July 2017
- 13 July, Thursday, for the issue of Thursday 20 July 2017
- 20 July, Thursday, for the issue of Thursday 27 July 2017
- 27 July, Thursday, for the issue of Thursday 03 August 2017
- 02 August, Wednesday, for the issue of Thursday 10 August 2017
- 10 August, Thursday, for the issue of Thursday 17 August 2017
- 17 August, Thursday, for the issue of Thursday 24 August 2017
- 24 August, Thursday, for the issue of Thursday 31 August 2017
- 31 August, Thursday, for the issue of Thursday 07 September 2017
- 07 September, Thursday, for the issue of Thursday 14 September 2017
- 14 September, Thursday, for the issue of Thursday 21 September 2017
- 20 September, Wednesday, for the issue of Thursday 28 September 2017
- 28 September, Thursday, for the issue of Thursday 05 October 2017
- 05 October, Thursday, for the issue of Thursday 12 October 2017
- 12 October, Thursday, for the issue of Thursday 19 October 2017
- 19 October, Thursday, for the issue of Thursday 26 October 2017
- 26 October, Thursday, for the issue of Thursday 02 November 2017 02 November, Thursday, for the issue of Thursday 09 November 2017
- 09 November, Thursday, for the issue of Thursday 16 November 2017
- 16 November, Thursday, for the issue of Thursday 23 November 2017
- 23 November, Thursday, for the issue of Thursday 30 November 2017
- 30 November, Thursday, for the issue of Thursday 07 December 2017 07 December, Thursday, for the issue of Thursday 14 December 2017
- 14 December, Thursday, for the issue of Thursday 21 December 2017
- 19 December, Tuesday, for the issue of Thursday 28 December 2017

LIST OF TARIFF RATES

FOR PUBLICATION OF NOTICES

COMMENCEMENT: 1 APRIL 2016

NATIONAL AND PROVINCIAL

Notice sizes for National, Provincial & Tender gazettes 1/4, 2/4, 3/4, 4/4 per page. Notices submitted will be charged at R1000 per full page, pro-rated based on the above categories.

Pricing for National, Provincial - Variable Priced Notices		
Notice Type Page Space New Price (R)		
Ordinary National, Provincial	1/4 - Quarter Page	250.00
Ordinary National, Provincial	2/4 - Half Page	500.00
Ordinary National, Provincial	3/4 - Three Quarter Page	750.00
Ordinary National, Provincial	4/4 - Full Page	1000.00

EXTRA-ORDINARY

All Extra-ordinary National and Provincial gazette notices are non-standard notices and attract a variable price based on the number of pages submitted.

The pricing structure for National and Provincial notices which are submitted as **Extra ordinary submissions** will be charged at **R3000** per page.

The **Government Printing Works** (**GPW**) has established rules for submitting notices in line with its electronic notice processing system, which requires the use of electronic *Adobe* Forms. Please ensure that you adhere to these guidelines when completing and submitting your notice submission.

CLOSING TIMES FOR ACCEPTANCE OF NOTICES

- 1. The Government Gazette and Government Tender Bulletin are weekly publications that are published on Fridays and the closing time for the acceptance of notices is strictly applied according to the scheduled time for each gazette.
- 2. Please refer to the Submission Notice Deadline schedule in the table below. This schedule is also published online on the Government Printing works website www.gpwonline.co.za

All re-submissions will be subject to the standard cut-off times. All notices received after the closing time will be rejected.

Government Gazette Type	Publication Frequency	Publication Date	Submission Deadline	Cancellations Deadline
National Gazette	Weekly	Friday	Friday 15h00 for next Friday	Tuesday, 15h00 - 3 days prior to publication
Regulation Gazette	Weekly	Friday	Friday 15h00, to be published the following Friday	Tuesday, 15h00 - 3 days prior to publication
Petrol Price Gazette	As required	First Wednesday of the month	One week before publication	3 days prior to publication
Road Carrier Permits	Weekly	Friday	Thursday 15h00, to be published the following Friday	3 days prior to publication
Unclaimed Monies (justice, labour or lawyers)	January / As required 2 per year	Any	15 January / As required	3 days prior to publication
Parliament (acts, white paper, green paper)	As required	Any		3 days prior to publication
Manuals	As required	Any	None	None
State of Budget (National Treasury)	Monthly	Any	7 days prior to publication	3 days prior to publication
Legal Gazettes A, B and C	Weekly	Friday	One week before publication	Tuesday, 15h00 - 3 days prior to publication
Tender Bulletin	Weekly	Friday	Friday 15h00 for next Friday	Tuesday, 15h00 - 3 days prior to publication
Gauteng	Weekly	Wednesday	Two weeks before publication	3 days after submission deadline
Eastern Cape	Weekly	Monday	One week before publication	3 days prior to publication
Northern Cape	Weekly	Monday	One week before publication	3 days prior to publication
North West	Weekly	Tuesday	One week before publication	3 days prior to publication
KwaZulu-Natal	Weekly	Thursday	One week before publication	3 days prior to publication
Limpopo	Weekly	Friday	One week before publication	3 days prior to publication
Mpumalanga	Weekly	Friday	One week before publication	3 days prior to publication
Gauteng Liquor License Gazette	Monthly	Wednesday before the First Friday of the month	Two weeks before publication	3 days after submission deadline
Northern Cape Liquor License Gazette	Monthly	First Friday of the month	Two weeks before publication	3 days after submission deadline
National Liquor License Gazette	Monthly	First Friday of the month	Two weeks before publication	3 days after submission deadline
Mpumalanga Liquor License Gazette	2 per month	Second & Fourth Friday	One week before	3 days prior to publication

EXTRAORDINARY GAZETTES

3. Extraordinary Gazettes can have only one publication date. If multiple publications of an Extraordinary Gazette are required, a separate Z95/Z95Prov Adobe Forms for each publication date must be submitted.

Notice Submission Process

- Download the latest Adobe form, for the relevant notice to be placed, from the Government Printing Works website www.gpwonline.co.za.
- The Adobe form needs to be completed electronically using Adobe Acrobat / Acrobat Reader. Only
 electronically completed Adobe forms will be accepted. No printed, handwritten and/or scanned Adobe forms
 will be accepted.
- 6. The completed electronic *Adobe* form has to be submitted via email to submit.egazette@gpw.gov.za. The form needs to be submitted in its original electronic *Adobe* format to enable the system to extract the completed information from the form for placement in the publication.
- Every notice submitted must be accompanied by an official GPW quotation. This must be obtained from the eGazette Contact Centre.
- 8. Each notice submission should be sent as a single email. The email **must** contain **all documentation relating** to a particular notice submission.
 - 8.1. Each of the following documents must be attached to the email as a separate attachment:
 - 8.1.1. An electronically completed Adobe form, specific to the type of notice that is to be placed.
 - 8.1.1.1. For National *Government Gazette* or *Provincial Gazette* notices, the notices must be accompanied by an electronic Z95 or Z95Prov *Adobe* form
 - 8.1.1.2. The notice content (body copy) **MUST** be a separate attachment.
 - 8.1.2. A copy of the official **Government Printing Works** quotation you received for your notice . (Please see Quotation section below for further details)
 - 8.1.3. A valid and legible Proof of Payment / Purchase Order: **Government Printing Works** account customer must include a copy of their Purchase Order. **Non-Government Printing Works** account customer needs to submit the proof of payment for the notice
 - 8.1.4. Where separate notice content is applicable (Z95, Z95 Prov and TForm 3, it should **also** be attached as a separate attachment. (*Please see the Copy Section below, for the specifications*).
 - 8.1.5. Any additional notice information if applicable.
- 9. The electronic Adobe form will be taken as the primary source for the notice information to be published. Instructions that are on the email body or covering letter that contradicts the notice form content will not be considered. The information submitted on the electronic Adobe form will be published as-is.
- 10. To avoid duplicated publication of the same notice and double billing, Please submit your notice ONLY ONCE.
- 11. Notices brought to **GPW** by "walk-in" customers on electronic media can only be submitted in *Adobe* electronic form format. All "walk-in" customers with notices that are not on electronic *Adobe* forms will be routed to the Contact Centre where they will be assisted to complete the forms in the required format.
- 12. Should a customer submit a bulk submission of hard copy notices delivered by a messenger on behalf of any organisation e.g. newspaper publisher, the messenger will be referred back to the sender as the submission does not adhere to the submission rules.

QUOTATIONS

- 13. Quotations are valid until the next tariff change.
 - 13.1. *Take note:* **GPW**'s annual tariff increase takes place on *1 April* therefore any quotations issued, accepted and submitted for publication up to *31 March* will keep the old tariff. For notices to be published from 1 April, a quotation must be obtained from **GPW** with the new tariffs. Where a tariff increase is implemented during the year, **GPW** endeavours to provide customers with 30 days' notice of such changes.
- 14. Each quotation has a unique number.
- 15. Form Content notices must be emailed to the *eGazette* Contact Centre for a quotation.
 - 15.1. The *Adobe* form supplied is uploaded by the Contact Centre Agent and the system automatically calculates the cost of your notice based on the layout/format of the content supplied.
 - 15.2. It is critical that these *Adobe* Forms are completed correctly and adhere to the guidelines as stipulated by **GPW**.

16. APPLICABLE ONLY TO GPW ACCOUNT HOLDERS:

- 16.1. GPW Account Customers must provide a valid GPW account number to obtain a quotation.
- 16.2. Accounts for GPW account customers must be active with sufficient credit to transact with GPW to submit notices.
 - 16.2.1. If you are unsure about or need to resolve the status of your account, please contact the **GPW** Finance Department prior to submitting your notices. (If the account status is not resolved prior to submission of your notice, the notice will be failed during the process).

17. APPLICABLE ONLY TO CASH CUSTOMERS:

- 17.1. Cash customers doing **bulk payments** must use a **single email address** in order to use the **same proof of payment** for submitting multiple notices.
- 18. The responsibility lies with you, the customer, to ensure that the payment made for your notice(s) to be published is sufficient to cover the cost of the notice(s).
- 19. Each quotation will be associated with one proof of payment / purchase order / cash receipt.
 - 19.1. This means that the quotation number can only be used once to make a payment.

COPY (SEPARATE NOTICE CONTENT DOCUMENT)

- 20. Where the copy is part of a separate attachment document for Z95, Z95Prov and TForm03
 - 20.1. Copy of notices must be supplied in a separate document and may not constitute part of any covering letter, purchase order, proof of payment or other attached documents.

The content document should contain only one notice. (You may include the different translations of the same notice in the same document).

20.2. The notice should be set on an A4 page, with margins and fonts set as follows:

Page size = A4 Portrait with page margins: Top = 40mm, LH/RH = 16mm, Bottom = 40mm; Use font size: Arial or Helvetica 10pt with 11pt line spacing;

Page size = A4 Landscape with page margins: Top = 16mm, LH/RH = 40mm, Bottom = 16mm; Use font size: Arial or Helvetica 10pt with 11pt line spacing;

CANCELLATIONS

- 21. Cancellation of notice submissions are accepted by GPW according to the deadlines stated in the table above in point 2. Non-compliance to these deadlines will result in your request being failed. Please pay special attention to the different deadlines for each gazette. Please note that any notices cancelled after the cancellation deadline will be published and charged at full cost.
- 22. Requests for cancellation must be sent by the original sender of the notice and must accompanied by the relevant notice reference number (N-) in the email body.

AMENDMENTS TO NOTICES

23. With effect from 01 October 2015, **GPW** will not longer accept amendments to notices. The cancellation process will need to be followed according to the deadline and a new notice submitted thereafter for the next available publication date.

REJECTIONS

- 24. All notices not meeting the submission rules will be rejected to the customer to be corrected and resubmitted. Assistance will be available through the Contact Centre should help be required when completing the forms. (012-748 6200 or email info.egazette@gpw.gov.za). Reasons for rejections include the following:
 - 24.1. Incorrectly completed forms and notices submitted in the wrong format, will be rejected.
 - 24.2. Any notice submissions not on the correct Adobe electronic form, will be rejected.
 - 24.3. Any notice submissions not accompanied by the proof of payment / purchase order will be rejected and the notice will not be processed.
 - 24.4. Any submissions or re-submissions that miss the submission cut-off times will be rejected to the customer. The Notice needs to be re-submitted with a new publication date.

APPROVAL OF NOTICES

- 25. Any notices other than legal notices are subject to the approval of the Government Printer, who may refuse acceptance or further publication of any notice.
- 26. No amendments will be accepted in respect to separate notice content that was sent with a Z95 or Z95Prov notice submissions. The copy of notice in layout format (previously known as proof-out) is only provided where requested, for Advertiser to see the notice in final Gazette layout. Should they find that the information submitted was incorrect, they should request for a notice cancellation and resubmit the corrected notice, subject to standard submission deadlines. The cancellation is also subject to the stages in the publishing process, i.e. If cancellation is received when production (printing process) has commenced, then the notice cannot be cancelled.

GOVERNMENT PRINTER INDEMNIFIED AGAINST LIABILITY

- 27. The Government Printer will assume no liability in respect of—
 - 27.1. any delay in the publication of a notice or publication of such notice on any date other than that stipulated by the advertiser;
 - 27.2. erroneous classification of a notice, or the placement of such notice in any section or under any heading other than the section or heading stipulated by the advertiser;
 - 27.3. any editing, revision, omission, typographical errors or errors resulting from faint or indistinct copy.

LIABILITY OF ADVERTISER

28. Advertisers will be held liable for any compensation and costs arising from any action which may be instituted against the Government Printer in consequence of the publication of any notice.

CUSTOMER INQUIRIES

Many of our customers request immediate feedback/confirmation of notice placement in the gazette from our Contact Centre once they have submitted their notice – While **GPW** deems it one of their highest priorities and responsibilities to provide customers with this requested feedback and the best service at all times, we are only able to do so once we have started processing your notice submission.

GPW has a 2-working day turnaround time for processing notices received according to the business rules and deadline submissions.

Please keep this in mind when making inquiries about your notice submission at the Contact Centre.

- 29. Requests for information, quotations and inquiries must be sent to the Contact Centre ONLY.
- 30. Requests for Quotations (RFQs) should be received by the Contact Centre at least **2 working days** before the submission deadline for that specific publication.

PAYMENT OF COST

- 31. The Request for Quotation for placement of the notice should be sent to the Gazette Contact Centre as indicated above, prior to submission of notice for advertising.
- 32. Payment should then be made, or Purchase Order prepared based on the received quotation, prior to the submission of the notice for advertising as these documents i.e. proof of payment or Purchase order will be required as part of the notice submission, as indicated earlier.
- 33. Every proof of payment must have a valid **GPW** quotation number as a reference on the proof of payment document.
- 34. Where there is any doubt about the cost of publication of a notice, and in the case of copy, an enquiry, accompanied by the relevant copy, should be addressed to the Gazette Contact Centre, **Government Printing Works**, Private Bag X85, Pretoria, 0001 email: info.egazette@gpw.gov.za before publication.
- 35. Overpayment resulting from miscalculation on the part of the advertiser of the cost of publication of a notice will not be refunded, unless the advertiser furnishes adequate reasons why such miscalculation occurred. In the event of underpayments, the difference will be recovered from the advertiser, and future notice(s) will not be published until such time as the full cost of such publication has been duly paid in cash or electronic funds transfer into the **Government Printing Works** banking account.
- 36. In the event of a notice being cancelled, a refund will be made only if no cost regarding the placing of the notice has been incurred by the **Government Printing Works**.
- 37. The **Government Printing Works** reserves the right to levy an additional charge in cases where notices, the cost of which has been calculated in accordance with the List of Fixed Tariff Rates, are subsequently found to be excessively lengthy or to contain overmuch or complicated tabulation.

Proof of publication

- 38. Copies of any of the *Government Gazette* or *Provincial Gazette* can be downloaded from the **Government Printing Works** website www.gpwonline.co.za free of charge, should a proof of publication be required.
- 39. Printed copies may be ordered from the Publications department at the ruling price. The **Government Printing Works** will assume no liability for any failure to post or for any delay in despatching of such *Government Gazette*(s).

GOVERNMENT PRINTING WORKS CONTACT INFORMATION

Physical Address:Postal Address:GPW Banking Details:Government Printing WorksPrivate Bag X85Bank: ABSA Bosman Street149 Bosman StreetPretoriaAccount No.: 405 7114 016Pretoria0001Branch Code: 632-005

For Gazette and Notice submissions: Gazette Submissions: E-mail: submit.egazette@gpw.gov.za
For queries and quotations, contact: Gazette Contact Centre: E-mail: info.egazette@gpw.gov.za

Tel: 012-748 6200

Contact person for subscribers: Mrs M. Toka: E-mail: subscriptions@gpw.gov.za

Tel: 012-748-6066 / 6060 / 6058

Fax: 012-323-9574

Provincial Notices • Provinsiale Kennisgewings

PROVINCIAL NOTICE 59 OF 2017



UBUHLEBEZWE MUNICIPALITY PROPERTY RATES BY-LAWS 2017/2018



PROPERTY RATES BY-LAWS 2017/2018



2017/2018

CONTENTS	PAGE NO.
Preamble	2
Definitions	3
Objects	6
Adoption and implementation of Rates Policy	7
Contents of Rates Policy	7
Enforcement of Rates Policy	8
General Valuation	9
Public Notice Of Valuation Rolls	9
Name and Commencement date	10



2017/2018

To provide for the levying and recovery of rates on ratable property within the Municipality's area of jurisdiction. UBuhlebezwe Municipality, hereby, in terms of section 6 of the Local Government: Municipal Property Rates Act, 2004, has by a way of a resolution adopted the Municipality's Property Rates By-law set out hereunder.

PREAMBLE

WHEREAS section 229(1) of the constitution requires a municipality to impose on property rates and surcharge on fees for the services provided by or on behalf of the municipality;

WHEREARS section 13 of the Municipal Systems Act read with section 162 of the Constitution require a municipality to promulgate municipal by-laws by publishing them in the gazette of the relevant province;

WHEREAS income derived from property rates is a critical source of revenue for municipalities to achieve their constitutional objectives, especially in arrears that have been neglected in the past due to racially discriminatory laws;

WHEREARS section 6 of the Local Government: Municipal Property Rates Act, 2004 requires a municipality to adopt by-laws to give effect to implementation of its property Rates policy; the by-laws may differentiate between different categories of properties and different categories of owners of properties liable for the payment of rates;

WHEREAS the Local Government: Municipal Property Rates Act, 2004 (Act No. 6 of 2004) came into effect on 2 July 2005.

NOW THEREFORE BE IT ENACTED by the Council of UBuhlebezwe Local Municipality, as follows:



2017/2018

1. DEFINITIONS

In these by-laws, any word or expression to which a meaning has been assigned in the Local Government; Municipal Property Rates Act, 2004, bears that meaning, and unless the context indicates otherwise –

"Agriculture" in relation to the use of a property, excludes the use of a property for the purpose of eco-tourism or for the trading in or hunting of game;

"business" in relation to property, means the use of property for the activity of buying, selling or trading in commodities or services on a property and includes any office or other accommodation on the same property and includes incidental to such activity, but does not include the business of agriculture, farming or any other business consisting of the cultivation of soils, the gathering in of crops, the rearing of livestock or the propagation and harvesting of fish or other aquatic organisms.

"Collection charges" means the charges which the Municipality is entitled to recover in terms of section 75A (1) of the Systems Act, and includes the administrative cost –

- a) Of reminding any ratepayers or customer of arrears
- b) And Of any notice rendered, sent, delivered or published to a ratepayer or customer in terms of this By-law or any other law.

"Municipality" means UBuhlebezwe municipality

"Category" means the category in relation to properties for the purpose of levying different rates, and category in relation to owners of properties for the purpose of granting exemptions, rebates and reductions.

"Constitution" means the Constitution of the Republic of South Africa, 1996 (Act No. 108 of 1996) as amended:

"Credit Control and Debt Collection By-laws" means the Municipality's promulgated Credit Control and Debt Collection By-laws, as amended from time to time.



2017/2018

"government property" means property owned and exclusively used by an organ of the state, excluding farm properties used for residential or agricultural purpose or not in use;

"non-permitted use" in relation to property, means any use of a property that is inconsistent with or in contravention with the permitted use of that property in which event and without condoning the no-permitted use of thereof, the property shall be valued as if it were used for such non-permitted purposes only;

"Improvement" means any building or structure on or under property, but excludes –

- (a) a structure constructed solely for the purpose of rendering the property suitable the erection of any immovable structure thereon; and
- (b) any building, structure or equipment or machinery referred to in a section 46(3) of the Local Government: Municipal Property Rates Act;

"Indigent" means any household that is legally a resident in the country and reside in UBuhlebezwe jurisdiction area, who due to a number of economic and social factors are unable to pay municipal basic services, and is registered by the municipality as such;

"Industrial" in relation to property, means the use of property for a branch of trade or manufacturing, production, assembling or processing of finished or partially finished products from raw materials or fabricated parts on such large scale that capital and labour are significantly involved, including any office or other accommodation on the property, the use of which is incidental to the use of factory.

"Municipal property" means any property retable or non-ratable, owned by the municipality;

Municipal Property Rates Act" means the Local Government: Municipal Property Rates Act,

"Municipality" means Ubuhlebezwe municipality established by in terms of section 2 of the Municipal Systems Act;

2004 (Act No. 6 of 2004);

"Municipal Finance Management Act" means the Local Government: Municipal Finance Management Act, 2003 (Act No 56 of 2003) as amended;



2017/2018

"Municipal Structures Act" means the Local Government: Municipal Structures Act, 1998 (Act No. 117 of 1998), as amended;

"Municipal Valuer" means the person designated as municipal valuer by the Municipality in terms of section 33 of the Municipal Property Rates Act;

"Owner" in relation to property means the owner as defined in section 1 of the Municipal Property Rates Act;

"Pensioner" for the purposes of this rates policy and eligibility for old age rebate; pensioner means any owner of a ratable property who has reached the age of 60 years or more during the financial year;

Permitted use", in relation to a property, means the limited purposes for which the property may be used in terms of—

- (a) Any restrictions imposed by
 - (I) a condition of title;
 - (ii) A provision of a town planning or land use scheme; or
- (b) Any legislation applicable to any specific property or properties; or
- (c) Any alleviation of any such restrictions;

"Property" means—

- (a) Immovable property registered in the name of a person, including, in the case of a sectional title scheme, a sectional title unit registered in the name of a person;
- (b) A right registered against immovable property in the name of a person, excluding a mortgage bond registered against the property;
- (c) A land tenure right registered in the name of a person or granted to a person in terms of legislation; or
- (d) Public service infrastructure;



2017/2018

"Rates Randage" means an amount in the rand levied by the Municipality on ratable property within a specified category.

"Rates Policy" means the policy on levying rates on ratable properties of UBuhlebezwe Municipality, contempted in chapter 2 of the Municipal Property Rates Act.

"Residential property" means a property included in a valuation roll in terms of section 48 (2)(b) as residential;

"Supplementary valuation roll" means a valuation roll referred to in section 78 of the Municipal Property Rates Act;

"Vacant land" in relation to property, means

- (a) land on which no immovable improvements have been erected; or
- (b) land, where the value added by immovable improvements is less than 10% of the value of the land with no immovable improvement on it applicable to urban and non-urban land;

"Valuation roll" means the valuation roll as referred to in section 30 of the Municipal Property Rates Act.

2. OBJECTS

To provide for by- laws to give effect to the rates policy of the municipality in terms of section 6(1) of the Local Government: Municipal Property Rates Act, (Act No. 6 of 2004), and to provide for any matters incidental thereto.



2017/2018

3. ADOPTION AND IMPLEMENTATION OF RATES POLICY

- 3.1. UBuhlebezwe Municipality shall adopt and implement the Rates Policy consistent with its Municipal Property Rates Act on the levying of rates on ratable property within its jurisdiction; and
- 3.2. UBuhlebezwe Municipality shall not be entitled to levy rates other than in terms of the Rates Policy.

4. CONTENTS OF RATES POLICY

The Rates Policy shall, inter alia:

- 4.1. Apply to all rates levied by the municipality pursuant to the adoption of the Annual Budget;
- 4.2.1. The municipality must in terms of section 3(3) of the Act, determine or provide criteria for the for the determination of categories of properties for the purpose of levying different rates and categories of owners of properties, or categories of properties, for the purpose of granting exemptions, rebates and reductions;
- 4.2.2. The municipality must consult the community in terms section 4 of the Act.
- 4.3. Municipal council must annually review, and if necessary, amend its rates policy, and any amendments to a rates policy must accompany the municipality's annual budget when it is tabled in council in terms of section 16(2) of the Municipal Finance Management Act.
- 4.4. The municipality will enforce mechanisms that are consistent with the Municipal Property Rates Act and the Local Government: Municipal Systems Act, 2000 (Act No. 32 of 2000).
- 4.5. Categories of ratable property for the purposes of levying differential rates are in terms of section 8(2) of the Municipal Property Rates Act, determined as follows:
 - (a) Residential properties
 - (b) Business and Commercial properties
 - (c) Industrial properties



2017/2018

- (d) Municipal property (ratable)
- (e) Municipal property (not ratable)
- (f) State-owned properties
- (g) Public Service Infrastructure
- (h) Agricultural
- (i) Agricultural vacant land
- (j) Non-permitted use
- (k) Vacant land
- (I) State Trust land

5. ENFORCEMENT OF THE RATES POLICY

- 5.1 The levying of rates on property will be effected in terms of the Municipality's Rates Policy from time to time.
- 5.2 The Municipality will, as part of each annual operating budget process, determine a rate in the rand to be levied on the market value of the property in every category of properties.
- 5.3 A municipality may in terms of the criteria set out in its rate policy exempt a specific category of owners properties, or the owners of a specific category of properties, from payment of a rate levied on their property or grant a specific category of owners of properties, a rebate on or a reduction in the rates payable in respect of their properties.
- 5.4 Rates will be recovered monthly and annually.
- 5.5 Recovery of rates due will be in accordance with the municipality's Credit Control Policy.



2017/2018

6. GENERAL VALUATION

- 6.1 The municipality will undertake a general valuation of all ratable properties in its area of jurisdiction.
- 6.2 The municipality will undertake supplementary valuations on an ongoing basis and prepare a supplementary valuation roll once during each financial year.
- 6.3 The municipality will in accordance with section 79 of the Municipal Property Rates Act, make amendments regularly to the particulars on the valuation roll.

7. PUBLIC NOTICE OF VALUATION ROLLS

- (1) The valuer of a municipality must submit the certified valuation roll to the municipal manager, and the municipal manager must within 21 days of receipt of the roll—
 - (a) publish in the prescribed form in the *Provincial Gazette*, and once a week for two consecutive weeks advertise in the media, a notice—
 - (i) stating that the roll is open for public inspection for a period stated in the notice, which may not be less than 30 days from the date of publication of the last notice; and
 - (ii) Inviting every person who wishes to lodge an objection in respect of any matter in, or omitted from, the roll to do so in the prescribed manner within the stated period;
 - (b) disseminate the substance of the notice referred to in paragraph (a) to the local community in terms of Chapter 4 of the Municipal Systems Act; and
 - (c) Serve, by ordinary mail or, if appropriate, in accordance with section 115 of the Municipal Systems Act, on every owner of property listed in the valuation roll a copy of the notice referred to in paragraph (a) together with an extract of the valuation roll pertaining to that owner's property.
- (2) If the municipality has an official website or another website available to it, the notice and the valuation roll must also be published on that website.



2017/2018

8. NAME AND COMMENCEMENT DATE

- 8.1 These by-laws will be known as UBuhlebezwe: Property Rates By-laws
- 8.2 These by-laws will come into effect on 1 July 2017



GENERAL RATES

General Rates and Refuse Tariffs 2017/2018

Introduction

This notice serves the confirmation of General Rates Assessment for the Financial Year 2017/2018

The General Rates assessments are based on the Local Government: Municipal Property Rates Act, 2004 (MPRA) (Act No. 6 of 2004) taking into consideration the application of the Municipal Property Rates Regulations as amended.

Regulations categorize rates ratio based applications which are below listed:

Category Rates Ratio in Relation with Residential Property

Residential Property	1: 1
Agriculture Property	1: 0.25
Public Serv. Infrastructure Prop	1: 0.30
Public Benefit Organization Prop	1: 0.25

This rates ratio applied on all general rated property as per MPRA and MPRR determined by the Minister for Cooperative Governance and Traditional Affairs, in concurrency with the Minister of Finance.

In determination of the General Rates Tariffs applicable for the 2017/2018 financial year, the following factors have been accounted:

- > Inflation Parameters,
- Expected shortfall on Operational Budget,
- Non Payments of said General Rates and
- Credit Control policy applicable on defaulters.

Recommendations

The following table reflects the 5.0% increase in the General Rates assessments from 2016/2017 to 2017/2018 financial years respectively.



GENERAL RATES

General Rates and Refuse Tariffs 2017/2018

DESCRIPTION	TARIFF	PROPOSED	GENERAL	PHASING-IN
	2016/2017	TARIF	REBATE	REBATE
		2017/2018		
Residential	0.01587	0.01666	Nil	Nil
State owned	0.01631	0.017125	20%	Nil
Vacan Land	0.01631	0.017125	Nil	Nil
Agricultural	0.00396	0.004158	50%	Nil
Public Service			60%	Nil
Infrastructure	0.00476	0.004998		
Communal Land	0.00396	0.004158	50%	Nil
Commercial	0.01631	0.017125	Nill	Nil
Industrial	0.01708	0.017934	Nill	Nil
Mining	0.17943	0.188401	Nil	Nil
Special purpose/Place of	Exempt on Rates	Exempt on rates	Exempt on Rates	Exempt on Rates
Worship				

THE IMPERMISSIBLE RATES

- 1. Municipality does not levy rates on the first **R55,000** of the market value of property assigned to the catagories below:
 - Residential Properties only.
 - R 15 000 impemissible rate plus and additional R 40 000
- 2. The Municipality does not levy rates on the first **R15 000** of the market value of property assigned to:
 - Commercial, Vacant land, Agricultural, Communal Land, mining and Industrial properties. NB: The additional rebate of not levying rates on the additional first R40 000 of the property value does NOT apply to these categories.
- 3. Public service infrastructure and State Owned property, the first 30% of the market value.



GENERAL RATES

General Rates and Refuse Tariffs 2017/2018

SECONDARY REBATE

Pensioners who wish to be granted with pensioners' rebate must make an application in a prescribed form, which is available at the front office by the cashier. This applications must be returned on the last day of April each year.

Secondary Rebates apply as follows:

Pensioners whose income R0 - R 3500 Rebate 100%

R3501 - R5000 Rebate 20%

Farmers Rebate: All farmers who are contributing to the farm workers will receive an additional rebate of up to 20% depending on the Council approval. The following must be provided to the farm community as the basic need in order for the farmer to be assessed and qualify:

Electricity, Water, Firewood, House, Schools and Sports facilities.

GENERAL

- 1. Rates will be payable in ten (10) monthly equal instalments with the first instalment being due at the end of August and the last instalment payable by end of May.
- 2. Ratepayers who want to pay annually, must apply in writting to the CFO and the notice must be receive on or before May 31, 2017. For annual rates, the final payment will be due at the end of February each year.
- 3. Unpaid monthly rates by last working day of each month will yeild an interest of 1.5% per month or part thereof during which such default continues.
- 4. Annual rates outstanding at end of February will be penalised at 1.5% interest on outstanding total.
- 5. All rates that remain unpaid at the end of June each year will be charged a collection charge of 10% on overdue amount.
- 6. Legal actions for all account holder with overdue account that are three (3) months and older will be taken and even be blacklisted until the account is settled.
- 7. Copy of the resolution and proposed amendments are available from the Municipal Offices during office hours.



UBUHLEBEZWE MUNICIPALITY GENERAL RATES

General Rates and Refuse Tariffs 2017/2018

Indigent Support Grant

Any person who **is 18 years of age and older** may apply for indigent support grant, who currently owes monies to the municipality, is the full time occupant or owner of the registered property in the municipality valuation roll and has a **Gross Income of R3,500.**

Child headed households may also apply for indigent support grant. See the Indigent Policy for further enquieries.

Further contact the Finance Department Accounts Section.

Refuse Tariffs 2017/2018

Category	Monthly
Households	R 127.15
Business - Large	R 2,550.14
Business - Small	R 875.12

HIRE OF HALLS

	Peace Initiative	Jolivet Hall	Highflats Hall	Other Halls
	Hall			
Weddings	R3 360.00	R1680.00	R2 205.00	R367.50
Funerals	R2 205.00	R1 102.50	R1 653.75	R367.50
Other	R3 360.00	-	R2 205.00	R367.50
celebrations				
Meeting	R3 360.00	R551.25	R1 102.50	R367.50
Deposit-	R1 680.00	R330.75	R551.25	R262.50
refundable				
Meetings	R1 575.00	-	-	-
Boardrooms main	R840.00	-	-	-
Boardrooms	R630.00	-	-	-
other				
Deposit for	R367.50	-	-	-
Boardrooms –				
refundable				



GENERAL RATES

General Rates and Refuse Tariffs 2017/2018

FAIRVIEW HALL HIRE

All tariffs will be charged per session (4 hours and 30 minutes)

Session 1 Between 9h00 and 13h30

Session 2 Between 14h00 and 18h30

Session 3 Between 19h30 and 24h00

Library Boardroom (charity/welfare)	R 840.00 per day
Promotion of cultures and education	R 525.00
Political meetings or similar nature	R1 155.00
Weddings and parties	R1 575.00
Religious services, charitable institutes or funerals	R 315.00
Use of commercial undertaking	R1 575.00

TENDER DOCUMENTS:

TENDER VALUE	TARIFF
From R 30 000- R 200 000	R 126.00
From R 200 000- R 500 000	R 367.50
From R 500 000- R 5 Million	R 630.00
From R 5 Million- upwards	R1 260.00



LGKZNG06-2017-MAY

REGION: ALL

Application Number: APP0083689

Applicant: M DLAMINI ID NO. 4105255251087

Association: NOT AVAILABLE

5) Existing Licence Holder: NOT APPLICABLE ID NO. NOT APPLICABLE

Type of application: NEW OPERATING LICENCE

9) Vehicle Type: MINIBUS 11) Region: UMGUNGUNDLOVU

Gazette Number: LGKZNG06-2017-MAY 2)

Applicant Address: 4) PO BOX289 **PLESSISLAER** 3201

Existing Licence Holder Address: NOT APPLICABLE

Operating Licence Number: NOTAVAILABLE

10) 1 X 12 (SEATED) + 0 (STANDING)

THE CONVEYENCE OF SCHOLARS AND THEIR PERSONAL EFFECTS:

FROM VACINITY HOUSE IN CALUZA LOCATION TO CALUZA ROAD, TURN RIGHT TO CALUZA, LEFT TO EDENDALE ROAD, RIGHT TO CLIPDRIFT ROAD, LEFT TO PRINCE ALFRED ROAD, LEFT TO PINE STREET TO ELANGENI PRIMARY SCHOOL. FROM ELANGENI STRAIGHT TURN RIGHT TO LONG MARKET STREET, LEFT TO WEST STREET, RIGHT BERG STREET TO BERG PRIMARY SCHOOL, RIGHT TO EAST STREET, RIGHT TO CHURCH STREET, LEFT TO BOSHOFF STREET, LEFT TO LONG MARKET ROAD TO TWINKLE START CRECHE. RIGHT TO RETINE STREET, RIGHT TO PRINCE ALFRED STREET TO TOY BOX SCHOOL AND PRINCE ALFRED SCHOOL. LEFT TO BOSHOFF STREET, LEFT TO BULWER STREET TO LONG MARKET GIRLS SCHOOL, LEFT TO RETINE STREET, RIGHT TO LONGMARKET STREET, LEFT TO EAST STREET, RIGHT TO OLD GREYTOWN ROAD, LEFT TO EASTWOOD ROAD TO FOREST HILL PRIMARY SCHOOL.

AFTERNOON TRIP SAME AS MORNING TRIP BUT DROP OFF BECOMES PICK UP POINTS.

3)



GAZETTE

LGKZNG06-2017-MAY

REGION: ALL

1) Application Number: APP0084778

Applicant: MM DUMAKUDE ID NO. 7507025579084

Association: STANGER TAXI OWNERS ASSOCIATION

5) Existing Licence Holder: NOT APPLICABLE

ID NO. NOT APPLICABLE

KWAZULU NATAL 4450

8)

2)

4)

6) Existing Licence Holder Address:

Gazette Number: LGKZNG06-2017-MAY

Operating Licence Number: NOTAVAILABLE

NOT APPLICABLE

Applicant Address:

P O BOX 3724

STANGER

7) Type of application: NEW OPERATING LICENCE

9) Vehicle Type: MINIBUS

10) 1 X 15 (SEATED) + 0 (STANDING)

11) Region: ILEMBE

12.1 STANGER TO DARNAL.

FROM STANGER TAXI RANK AT THE CORNER OF CATO STREET AND BALCOMB STREET, TURN LEFT INTO BALCOMB STREET, TURN RIGHT INTO GLEDOWMILL ROAD, TURN LEFT INTO R102 TURN LEFT INTO D 159 CROSS RAILWAY BRIDGE (PICK AND DROP PASSENGERS) PROCEED AND TURN RIGHT, CROSS A BRIDGE TOWARDS HULLET SUGARMILL DROP OFF AND PICK UP PASSENGERS AT THE CORNER OF NALLAH AND SAMARDEE ROAD IN DARNAL.

12.2 STANGER TO MANDEN.

IFROM STANGER TAXI RANK AT THE CORNER OF CATO AND BALCOMB STREET, TURN LEFT INTO BALCOMB STREET, TURN RIGHT INTO GLEDOWMILL ROAD, TURN LEFT TO JOIN R102 PROCEED PASSING NEWGEUDELAND, DARNAL, ZINKWAZI, FORT PEARSON TUGELA, TURN LEFT TO JOIN D 258 PROCEED AND TURN RIGHT INTO P459 PROCEED AND TURN LEFT AT THE SET OF ROBOTS, PROCEED AND TURN LEFT INTO MANDENI TAXI RANK, DROP OFF PASSENGERS AND PICK UP PASSENGERS TO STANGER TAXI RANK USING THE SAME ROUTE.

12.3 .STANGER TO PIETERMARITZBURG.

FROM STANGER TAXI RANK RIGHT AT THE CORNER OF CATO AND BALCOMB STREET, TURN RIGHT INTO BALCOMB STREET, TURN LEFT INTO CATO STREET, TURN RIGHT INTO MAHTMA GHANDI STREET WHICH BECOMES ALBERT LUTHULI STREET, JOIN R74, PASS MAPHUMULO, PASS KRANSKOP AND PROCEED WITH R74 PROCEED AND TURN LEFT INTO R33 PROCEED PASSING SEVEN OAK, PASS NEW HANOVER PROCEED WITH R33 AND TURN LEFT TO BHAMBATHA ROAD WHICH BECOMES DR CHOTA MOTALA ROAD BECOMING CHURCH STREET TURN LEFT TO PIETERMARITZBURG TAXI RANK (DROP OFF AND PICK UP PASSENGERS TO STANGER TAXI RANK USING THE SAME ROUTE).

12.4 STANGER TO MANGUZI FROM STANGER TAXI RANK AT THE CORNER OF CATO STREET AND BALCOMB STREET, TURN LEFT INTO BALCOMB STREET, TURN RIGHT INTO GLEDOWMILL ROAD, TURN LEFT INTO R102 PASSING MANDINI, GINGINDLOVU AND TURN LEFT INTO R66, TURN RIGHT INTO R102 TO MTHUNZINI, PASS MTUNZINI, PASS EMPANGENI USING R102 JOIN N2 TO MTUBATUBA PASS HLUHLUWE, PASS MKHUZE, TURN RIGHT INTO P522/1 PASS JOZINI PROCEED AND TURN RIGHT INTO P55/2 PROCEED TO OPHONDWENI AND DROP OFF PASSENGERS PROCEED AND JOIN R22, PROCEED UNTIL MANGUZI THEN TURN RIGHT INTO MANGUZI TAXI RANK (DROP OFF AND PICK UP PASSENGERS AND BACK TO STANGER TAXI RANK)



LGKZNG06-2017-MAY

REGION: ALL

- 12.5 STANGER TO BALLITO BAY FROM STANGER TAXI RANK AT THE CORNER OF CATO AND BALCOMB STREET, TURN LEFT INTO BALCOMB STREET, TURN RIGHT INTO GLEDOWMILL ROAD, TURN RIGHT INTO R102 PASS NTSHAWINI, MELLVILLE, GROUTVILLE START PICKING UP AND DROPPING OFF AT ETETE PROCEED TO SHAKASKRAAL RAILWAY STATION (PICK AND DROP) PROCEED AND TURN LEFT INTO SALT ROCK ROAD CROSS N2 FREEWAY PROCEED PASS SIZANI SCHOOL, PASS SHELL GARAGE, PASS SALT ROCK HOTEL ,JOIN DOLPHIN CRESCENT ROAD ,JOIN OCEAN DRIVE, JOIN DOLPHIN CRESCENT PROCEED AND TURN RIGHT INTO COMPENSATION BEACH BOULEVARD ROAD PROCEED AND TURN INTO TAXI STOP NEXT TO SPAR (DROP OFF AND PICK UP PASSENGERS), RETURN USING COMPENSATION BEACH ROAD , TURN LEFT TO JOIN HAWKINS ROAD, LEFT INTO BALLITO DRIVE PASS CALTEX GARAGE PROCEED TO A TRAFFIC CIRCLE AND TURN LEFT INTO BALLITO BUSINESS PARK (DROP OFF AND PICK UP PASSENGERS) RETURN TO STANGER TAXI RANK USING BALLITO DRIVE TURN LEFT TO JOIN N2 PROCEED TURN LEFT TO JOIN SALT ROCK ROAD, TURN RIGHT TO JOIN R102 PASS UMHLALI POLICE STATION, PASS STANGER POLICE STATION JOIN ALBERT LUTHULI STREET , TURN RIGHT INTO BALCOMB STREET AND TURN LEFT INTO STANGER TAXI RANK (DROP OFF AND PICK UP PASSENGERS).
- 12.6 FROM STANGER TAXI RANK TURN LEFT INTO BELCOMB STREET TURN LEFT TO GLEDOW MILL TURN RIGHT INTO KING SHAKA STREET TURN LEFT INTO R74 PASS STANGER KEARSENEY, DROP OFF PASSENGERS PASS KWANYONGO SPAZA SHOP AT MADUNDUBE AND DROP OF PASSENGERS TURN LEFT TO GLENDALE ROAD PASSING NYASENI STORE TO EMKHAMBINI STOP AT MADUNDUBE, DROP OFF AND PICK UP AT RETURN TO STANGER TAXI RANK ON THE SAME ROUTE.
- 12.7 .STANGER TO BALLITO BAY.

FROM STANGER TAXI RANK AT THE CORNER OF CATO AND BALCOMB STREET, TURN LEFT INTO BALCOMB STREET, TURN RIGHT INTO GLEDOWMILL ROAD, TURN RIGHT INTO R102 PASS NTSHAWINI, MELLVILLE, GROUTVILLE START PICKING UP AND DROPPING OFF AT ETETE PROCEED TO SHAKASKRAAL RAILWAY STATION (PICK AND DROP) PROCEED AND TURN LEFT INTO SALT ROCK ROAD CROSS N2 FREEWAY PROCEED PASS SIZANI SCHOOL, PASS SHELL GARAGE, PASS SALT ROCK HOTEL, JOIN DOLPHIN CRESCENT ROAD, JOIN OCEAN DRIVE, JOIN DOLPHIN CRESCENT PROCEED AND TURN RIGHT INTO COMPENSATION BEACH BOULEVARD ROAD PROCEED AND TURN INTO TAXI STOP NEXT TO SPAR (DROP OFF AND PICK UP PASSENGERS), RETURN USING COMPENSATION BEACH ROAD, TURN LEFT TO JOIN HAWKINS ROAD, LEFT INTO BALLITO DRIVE PASS CALTEX GARAGE PROCEED TO A TRAFFIC CIRCLE AND TURN LEFT INTO BALLITO BUSINESS PARK (DROP OFF AND PICK UP PASSENGERS) RETURN TO STANGER TAXI RANK USING BALLITO DRIVE TURN LEFT TO JOIN N2 PROCEED TURN LEFT TO JOIN SALT ROCK ROAD, TURN RIGHT TO JOIN R102 PASS UMHLALI POLICE STATION, PASS STANGER POLICE STATION JOIN ALBERT LUTHULI STREET, TURN RIGHT INTO BALCOMB STREET AND TURN LEFT INTO STANGER TAXI RANK (DROP OFF AND PICK UP PASSENGERS).

- 12.8 FROM STANGER TAXI RANK LEFT BALCOMB STREET, TURN RIGHT TO GLEDOW MILL ROAD TURN RIGHT TO R102 TURN RIGHT INTO NEW GEELERLAND AND DROP OFF AND PICK UP PASSENGERS AND RETURN TO STANGER TYAXI RANK ON THE SAME ROUTE.
- 12.9 FROM STANGER TAXI RANK, TURN RIGHT INTO GLEDOW MILL ROAD, TURN RIGHT INTO R102
 PROCEED ALONG R102,, TURN LEFT AND PASS GROUTVILLE CLINIC PASS ALDENVILLE PRIMARY
 SCHOOL PASS THE CHARLOTEDALE RAILWAY STATION, TURN LEFT TO CHARLOTEDALE INFORMAL
 SETTELMENT, PICK UP AND DROP PASSENGERS AND RETURN TO STANGER TAXI RANK ON THE SAME
 ROUTE.
- 12.10 FROM STANGER TAXI RANK RIGHT TO BALCOMB STREET LEFT TO CHIEF ALBERT STREET PROCEED PASSING STANGER POLICE STATION, TURN RIGHT TO R102 PASSING CRANBROOK ROAD PROCEED ALONG CRANBOOK ROAD AND PASS ZILUNGISELE PRIOMARY SCHOOL AND MGIGIMBE PRIMARY SCHOOL BOTH ON THE LEFT AND AT CRANBROOK PICK AND DROP PASSENGERS AND RETURN TO STANGER TAXI RANK ON THE SAME ROUTE.
- 12.11 FROM STANGER TAXI RANK RIGHT INTO BALCOMB STREET LEFT INTO GLEDOMILL ROAD, TURN RIGHT INTO KING SHAKA ROAD PROCEED ALONG DOESBURGH ROAD, TURN LEFT TO P10 PASS SHAKAMBULA PASS EMPUMELELO CLINIC LEFT INTO DORINGKOP DROP AND PICK UP PASSENGERS AND RETURN ON TO STANGER TAXI RANK ON THE SAME ROUTE.
- 12.12 FROM STANGER TAXI RANK, RIGHT BALCOMBE STREET, TURN LEFT TO CHIEF ALBERT LUTHULI STREET PROCEED PASSING STANGER POLICE STATION, TURN RIGHT TO R102 PROCEED ALONG R102, TURN RIGHT ON COMPENSATION ROAD PROCEED TO DRIEFONTEIN TAXI RANK DROP AND PICK UP PASSENGERS AND RETURN TO STANGER TAXI RANK ON THE SAME ROUTE.



LGKZNG06-2017-MAY

REGION: ALL

12.13	FROM STANGER TAXI RANK TURN LEFT TO BALCOMB STREET TURN RIGHT TO GLEDOW MILL TURN LEFT TO R102 NORTH, PROCEED STRAIGHT UNTIL TURN LEFT TO R34 TURN RIGHT TO UNNAMED ROAD AFTER MAXWELL TURN RIGHT TO COMMERCIAL ROAD AND TURN RIGHT INTO EMPANGENI B RANK. DROP OF AND PICK UP PASSENGERS AND RETURN TO STANGER TAXI RANK ON THE SAME ROUTE.
12.14	FROM STANGER TAXI RANK TURN LEFT TO BALCOMB TURN, RIGHT TO GLEDOW MILL ROAD, LEFT TO R102 TURN RIGHT TO JOIN R74 PROCEED STRAIGHT UNTIL YOU JOIN N2 SOUTH FREEWAY PROCEED AND TURN TO THE FIRST LEFT TURN OFF, TURN RIGHT TO D226 AND CROSS OVER N2 FREEWAY, TURN TO THE FIRST RIGHT PALM LAND PASSING B&B TO ETHEMBENI TWO DROP OFF AND PICK UP PASSENGERS AND RETURN TO STANGER TAXI RANK ON THE SAME ROUTE
12.15	FROM STANGER TAXI RANK TURN LEFT TO BALCOMB STREET TURN RIGHT INTO GLEDOW MILL ROAD CROSS R102 THEN PROCEED ALONG GLEDOW MILL ROAD PASSING GLEDOW SUGAR MILL DROP OFF PASSENGERS TO GLEDOW MINI MARKET AND DROP OFF AND PICK UP PASSENGERS PROCEED TO GLEDOW MILL MINI MARKET AND DROP OFF AND PICK UP PASSENGERS AND RETURN TO STANGER TAXI RANK IN THE SAME ROUTE.
12.16	FROM STANGER TAXI RANK TURN LEFT INTO BELCOMB STREET TURN LEFT INTO GLEDOW MILL ROUTE, RIGHT INTO KING SHAKA STREET LEFT INTO R74, PROCEED AND TURN LEFT INTO DURBAN STREET INTO GREYTOWN TAXI RANK DROP OFF AND PICK UP PASSENGERS RETURN TO STANGER TAXI RANK ON THE SAME ROUTE.
12.17	FROM STANGER TAXI RANK TURN INTO BALCOMB STREET TURN LEFT INTO CHIEF ALBERT STREET PASSING STANGER POLICE STATIONTURN RIGHT TO JOIN R102 PASSING NONHLEVU HIGH SCHOOL AT GROUTVILLE DROP OFF AND PICK UP PASSENGER AND TURN RIGHT TO D393 AT GROUTVILLE DROP OFF AND PICK UP PASSENGERS AND RETURN TO STANGER TAXI RANK ON THE SAME ROUTE.
12.18	FROM STANGER TAXI RANK TURN RIGHT TO BALCOMB STREET AND LEFT TO ALBERT LUTHULI STREET JOIN R102 PROCEED AND TURN RIGHT TO NOKUKHANYA LUTHULI STREET PASS LUTHULI MUSEUM, TURN LEFT AT THE T JUNCTION PASS THE GRAVE YARD AT MELANDA TO DROP OF AND PICK UP PASSENGERS AND RETURN TO STANGER TAXI RANK ON THE SAME ROUTE.
12.19	FROM STANGER TAXI RANK RIGHT INTO BALCOMB STREET LEFT INTO GLEDMILL ROAD, TURN RIGHT INTO KING SHAKA PROCEED INTO DOESBURG ROAD, LEFT INTO LINDELANI ROAD DROP OFF AND PICK UP PASSENGERS AND RETURN TO STANGER TAXI RANK ON THE SAME ROUTE.
12.20	FROM STANGER TAXI RANK LEFT ONTO BALCOMB STREET TURN RIGHT INTO GLEDOW MILL ROAD LEFT INTO R102 RIGHT INTO R74 PROCEED TO JOIN N2 NORTH FREEWAY PASS MTHUNZINI TOLL PLAZA, PROCEED UNTIL TURN RIGHT TO JOIN TO JOIN R618 TURN LEFT TO INYATHI ROAD AND TURN RIGHT INTO MTUBATUBA TAXI RANK, DROP OFF AND PICK UP RETURN TO STANGER TAXI RANK ON THE SAME ROUTE.
12.21	FROM STANGER TAXI RANK TURN INTO BALCOMB STREET TURN LEFT INTO CHIEF ALBERT STREET PASSING STANGER POLICE STATION TURN INTO R102 TURN RIGHT INTO CEMETERY ROAD PROCEED TO NKOBONGO TOWNSHIP DROP OFF AND PICK UP PASSENGER AND RETURN TO STQANGER TAXI RANK ON THE SAME route.
12.22	FROM STANGER TAXI RANK TURN RIGHT TO BALCOMB STREET TURN LEFT INTO CHIEF ALBERT STREET PROCEED STANGER PASSING POLICE STATION JOIN R102 TURN RIGHT AT GLEDOW CROSSING AND TURN RIGHT INTO NTSHAWINI AREA THEN LEFT AT MAGANGA COTTAGE TO DROP AND PICK PASSENGERS AND RETURN TO STANGER TAXI RANK ON THE SAME.
12.23	FROM STANGER TAXI RANK TURN INTO BALCOMB STREET TURN RIGHT GELDOW MILL ROAD, TURN LEFT INTO R102, TURN LEFT TO DARNALL ROAD, TURN LEFT AND PROCEED NYATHIKAZI PROCEED TO NYATHIKAZI DROP OFF AND PICK UP PASSENGER AND RETURN TO STANGER TAXI RANK ON THE SAME ROUTE
12.24	FROM STANGER TAXI RANK LEFT TO BALCOMB STREET TURN LEFT TO GLEDOW MILL ROAD, TURN RIGHT TO KING SHAKA ROAD PROCEED ALONG DOESBURG ROAD TURN LEFT TO SANSOSI PICK UP AND DROP OFF PASSENGERS AND RETURN TO STANGER TAXI RANK ON THE SAME ROUTE.
12.25	FROM STANGER TAXI RANK TURN INTO BALCOMB STREET TURN LEFT INTO CHIEF ALBERT STREET PASSING STANGER POLICE STATION TURN INTO R102 INTO SHAKASKRAAL CBD TURN RIGHT INTO SCHOOL ROAD PROCEED TO NKOBONGO TOWNSHIP DROP OFF AND PICK UP PASSENGER AND RETURN TO STANGER TAXI RANK ON THE SAME ROUTE.



LGKZNG06-2017-MAY

REGION: ALL

12.26	FROM STANGER TAXI RANK TURN LEFT TO BALCOMB STREET TURN LEFT INTO GLEDOW MILL RAOD TURN RIGHT INTO KING SHAKA, TURN LEFT INTO MAHATMA GANDI ROAD TURN RIGHT INTO CATO STREET ALONG SHAKAVILLE, DROP OFF PASSENGER AND PICK UP TURN LEFT TO BAUHINIA RIGHT INTO SHAKAVILLE STREET LEFT TO SCHOOL STREET LEFT TO MDIMA RIGHT TO MAFAVUKE, RIGHT TO NOBAMBA RIGHT TO MFECANE AND DROP OFF AND PICK UP PASSENGERS AND RETURN TO STANGER TAXI RANK ON THE SAME ROUTE.
12.27	FROM STANGER TAXI RANK TURN LEFT TO BALCOMB STREET TURN RIGHT TO GLEDOW MILL ROAD PROCEED AND TURN RIGHT TO JOIN R102 ALONG R102 TURN LEFT SALT ROCK ROAD AND CROSSOVER N2 FREEWAY INTO SHEFIELD BEACH ROAD PROCEED SHEFIELD BEACH ROAD DROP OFF PASSENGERS PASSING CBD TO BP GARAGE TO SHEFIELD BEACH DROP OFF AND PICK UP PASSENGERS AND RETURN TO STANGER TAXI RANK ON THE SAME ROUTE.
12.28	FROM STANGER TAXI RANK TURN INTO BALCOMB STREET TURN LEFT INTO CHIEF ALBERT STREET PASSING STANGER POLICE STATION TURN INTO R102 TURN RIGHT TO ZIHLABATHINI PASSING LLOYD SCHOOL TURN LEFT PROCEED TO SHOMBELA TOWNSHIP DROP OFF AND PICK UP PASSENGER AND RETURN TO STANGER TAXI RANK ON THE SAME ROUTE.
12.29	FROM STANGER TAXI RANK TURN LEFT INTO BALCOMB STREET TURN RIGHT INTO GLEDOW MILL ROAD, TURN LEFT INTO R102 PROCEED, TURN LEFT BDWOOD ROAD PASS BP GARAGE PROCEED HLOMENDLINI TOWNSHIP DROP OF AND PICK UP PASSENGERS AND RETURN TO STANGER TAXI RANK ON THE SAME ROUTE.
12.30	FROM STANGER TAXI RANK TURN INTO BALCOMB STREET TURN LEFT INTO CHIEF ALBERT LUTHULI PROCEED PASSING STANGER POLICE STATION TURN RIGHT R102 PROCEED TUR4 RIGHT TETE TOWNSHIP DROP OFF AND PICK UP PASSENGER AND RETURN TO STANGER TAXI RANK ON THE SAME ROUTE.
12.31	FROM STANGER TAXI RANK TURN LEFT TO BALCOMB STREET TURN RIGHT TO R102, TURN LEFT BEFORE PASSING GROUTVILLE HIGH SCHOOL THEN INTO D226 AT THEMBENI ONE (MJOSTY STOP) TO DROP OFF AND PICK UP PASSENGERS AND RETURN TO STANGER TAXI RANK ON THE SAME ROUTE.
12.32	FROM STANGER TAXI RANK LEFT INTO BALCOMB STREET TURN LEFT INTO CHIEF ALBERT LUTHULI STREET PROCEED PASSING STANGER POLICE STATION TURN RIGHT TO JOIN R102 TURN LEFT TINLEY MANOR ROAD PASS UNDERNEATH THE BRIDGE PROCEED STRAIGHT TO TINLEY MANOR PICK UP AND DROP OFF AND PICK UP PASSENGERS AND RETURN TO STANGER TAXI RANK ON THE SAME ROUTE.

2)

4)

6)

3)



GAZETTE

LGKZNG06-2017-MAY

REGION: ALL

1) Application Number: APP0084792

Applicant: MM DUMAKUDE ID NO. 7507025579084

Association: STANGER TAXI OWNERS ASSOCIATION

5) Existing Licence Holder: NOT APPLICABLE

ID NO. NOT APPLICABLE

KWAZULU NATAL 4450

Applicant Address:

P O BOX 3724

STANGER

Existing Licence Holder Address: NOT APPLICABLE

7) Type of application: NEW OPERATING LICENCE

8) Operating Licence Number: NOTAVAILABLE

Gazette Number: LGKZNG06-2017-MAY

9) Vehicle Type: MINIBUS

10) 1 X 15 (SEATED) + 0 (STANDING)

11) Region: ILEMBE

12.1 STANGER TO DARNAL.

FROM STANGER TAXI RANK AT THE CORNER OF CATO STREET AND BALCOMB STREET, TURN LEFT INTO BALCOMB STREET, TURN RIGHT INTO GLEDOWMILL ROAD, TURN LEFT INTO R102 TURN LEFT INTO D 159 CROSS RAILWAY BRIDGE (PICK AND DROP PASSENGERS) PROCEED AND TURN RIGHT, CROSS A BRIDGE TOWARDS HULLET SUGARMILL DROP OFF AND PICK UP PASSENGERS AT THE CORNER OF NALLAH AND SAMARDEE ROAD IN DARNAL.

12.2 STANGER TO MANDEN.

IFROM STANGER TAXI RANK AT THE CORNER OF CATO AND BALCOMB STREET, TURN LEFT INTO BALCOMB STREET, TURN RIGHT INTO GLEDOWMILL ROAD, TURN LEFT TO JOIN R102 PROCEED PASSING NEWGEUDELAND, DARNAL, ZINKWAZI, FORT PEARSON TUGELA, TURN LEFT TO JOIN D 258 PROCEED AND TURN RIGHT INTO P459 PROCEED AND TURN LEFT AT THE SET OF ROBOTS, PROCEED AND TURN LEFT INTO MANDENI TAXI RANK, DROP OFF PASSENGERS AND PICK UP PASSENGERS TO STANGER TAXI RANK USING THE SAME ROUTE.

12.3 .STANGER TO PIETERMARITZBURG.

FROM STANGER TAXI RANK RIGHT AT THE CORNER OF CATO AND BALCOMB STREET, TURN RIGHT INTO BALCOMB STREET, TURN LEFT INTO CATO STREET, TURN RIGHT INTO MAHTMA GHANDI STREET WHICH BECOMES ALBERT LUTHULI STREET, JOIN R74, PASS MAPHUMULO, PASS KRANSKOP AND PROCEED WITH R74 PROCEED AND TURN LEFT INTO R33 PROCEED PASSING SEVEN OAK, PASS NEW HANOVER PROCEED WITH R33 AND TURN LEFT TO BHAMBATHA ROAD WHICH BECOMES DR CHOTA MOTALA ROAD BECOMING CHURCH STREET TURN LEFT TO PIETERMARITZBURG TAXI RANK (DROP OFF AND PICK UP PASSENGERS TO STANGER TAXI RANK USING THE SAME ROUTE).

12.4 STANGER TO MANGUZI FROM STANGER TAXI RANK AT THE CORNER OF CATO STREET AND BALCOMB STREET, TURN LEFT INTO BALCOMB STREET, TURN RIGHT INTO GLEDOWMILL ROAD, TURN LEFT INTO R102 PASSING MANDINI, GINGINDLOVU AND TURN LEFT INTO R66, TURN RIGHT INTO R102 TO MTHUNZINI, PASS MTUNZINI, PASS EMPANGENI USING R102 JOIN N2 TO MTUBATUBA PASS HLUHLUWE, PASS MKHUZE, TURN RIGHT INTO P552/1 PASS JOZINI PROCEED AND TURN RIGHT INTO P55/2 PROCEED TO OPHONDWENI AND DROP OFF PASSENGERS PROCEED AND JOIN R22, PROCEED UNTIL MANGUZI THEN TURN RIGHT INTO MANGUZI TAXI RANK (DROP OFF AND PICK UP PASSENGERS AND BACK TO STANGER TAXI RANK)



LGKZNG06-2017-MAY

REGION: ALL

- 12.5 STANGER TO BALLITO BAY FROM STANGER TAXI RANK AT THE CORNER OF CATO AND BALCOMB STREET, TURN LEFT INTO BALCOMB STREET, TURN RIGHT INTO GLEDOWMILL ROAD, TURN RIGHT INTO R102 PASS NTSHAWINI, MELLVILLE, GROUTVILLE START PICKING UP AND DROPPING OFF AT ETETE PROCEED TO SHAKASKRAAL RAILWAY STATION (PICK AND DROP) PROCEED AND TURN LEFT INTO SALT ROCK ROAD CROSS N2 FREEWAY PROCEED PASS SIZANI SCHOOL, PASS SHELL GARAGE, PASS SALT ROCK HOTEL ,JOIN DOLPHIN CRESCENT ROAD ,JOIN OCEAN DRIVE, JOIN DOLPHIN CRESCENT PROCEED AND TURN RIGHT INTO COMPENSATION BEACH BOULEVARD ROAD PROCEED AND TURN INTO TAXI STOP NEXT TO SPAR (DROP OFF AND PICK UP PASSENGERS), RETURN USING COMPENSATION BEACH ROAD , TURN LEFT TO JOIN HAWKINS ROAD, LEFT INTO BALLITO DRIVE PASS CALTEX GARAGE PROCEED TO A TRAFFIC CIRCLE AND TURN LEFT INTO BALLITO BUSINESS PARK (DROP OFF AND PICK UP PASSENGERS) RETURN TO STANGER TAXI RANK USING BALLITO DRIVE TURN LEFT TO JOIN N2 PROCEED TURN LEFT TO JOIN SALT ROCK ROAD, TURN RIGHT TO JOIN R102 PASS UMHLALI POLICE STATION, PASS STANGER POLICE STATION JOIN ALBERT LUTHULI STREET , TURN RIGHT INTO BALCOMB STREET AND TURN LEFT INTO STANGER TAXI RANK (DROP OFF AND PICK UP PASSENGERS).
- 12.6 FROM STANGER TAXI RANK TURN LEFT INTO BELCOMB STREET TURN LEFT TO GLEDOW MILL TURN RIGHT INTO KING SHAKA STREET TURN LEFT INTO R74 PASS STANGER KEARSENEY, DROP OFF PASSENGERS PASS KWANYONGO SPAZA SHOP AT MADUNDUBE AND DROP OF PASSENGERS TURN LEFT TO GLENDALE ROAD PASSING NYASENI STORE TO EMKHAMBINI STOP AT MADUNDUBE, DROP OFF AND PICK UP AT RETURN TO STANGER TAXI RANK ON THE SAME ROUTE.
- 12.7 .STANGER TO BALLITO BAY.

FROM STANGER TAXI RANK AT THE CORNER OF CATO AND BALCOMB STREET, TURN LEFT INTO BALCOMB STREET, TURN RIGHT INTO GLEDOWMILL ROAD, TURN RIGHT INTO R102 PASS NTSHAWINI, MELLVILLE, GROUTVILLE START PICKING UP AND DROPPING OFF AT ETETE PROCEED TO SHAKASKRAAL RAILWAY STATION (PICK AND DROP) PROCEED AND TURN LEFT INTO SALT ROCK ROAD CROSS N2 FREEWAY PROCEED PASS SIZANI SCHOOL, PASS SHELL GARAGE, PASS SALT ROCK HOTEL ,JOIN DOLPHIN CRESCENT ROAD ,JOIN OCEAN DRIVE, JOIN DOLPHIN CRESCENT PROCEED AND TURN RIGHT INTO COMPENSATION BEACH BOULEVARD ROAD PROCEED AND TURN INTO TAXI STOP NEXT TO SPAR (DROP OFF AND PICK UP PASSENGERS), RETURN USING COMPENSATION BEACH ROAD , TURN LEFT TO JOIN HAWKINS ROAD, LEFT INTO BALLITO DRIVE PASS CALTEX GARAGE PROCEED TO A TRAFFIC CIRCLE AND TURN LEFT INTO BALLITO BUSINESS PARK (DROP OFF AND PICK UP PASSENGERS) RETURN TO STANGER TAXI RANK USING BALLITO DRIVE TURN LEFT TO JOIN N2 PROCEED TURN LEFT TO JOIN SALT ROCK ROAD, TURN RIGHT TO JOIN R102 PASS UMHLALI POLICE STATION, PASS STANGER POLICE STATION JOIN ALBERT LUTHULI STREET , TURN RIGHT INTO BALCOMB STREET AND TURN LEFT INTO STANGER TAXI RANK (DROP OFF AND PICK UP PASSENGERS).

- 12.8 FROM STANGER TAXI RANK TURN LEFT INTO BALCOMB STREET, RIGHT INTO GLEDOW MILL ROAD TURN LEFT INTO R102 TURN RIGHT INTO R74 PROCEED TO BLYTHEDALE BEACH TO DROP OFF AND PICK UP PASSENGERS AND RETURN TO STANGER TAXI RANK ON THE SAMEROUTE.
- 12.9 FROM STANGER TAXI RANK, TURN RIGHT INTO GLEDOW MILL ROAD, TURN RIGHT INTO R102
 PROCEED ALONG R102,, TURN LEFT AND PASS GROUTVILLE CLINIC PASS ALDENVILLE PRIMARY
 SCHOOL PASS THE CHARLOTEDALE RAILWAY STATION, TURN LEFT TO CHARLOTEDALE INFORMAL
 SETTELMENT, PICK UP AND DROP PASSENGERS AND RETURN TO STANGER TAXI RANK ON THE SAME
 ROUTE.
- 12.10 FROM STANGER TAXI RANK RIGHT TO BALCOMB STREET LEFT TO CHIEF ALBERT STREET PROCEED PASSING STANGER POLICE STATION, TURN RIGHT TO R102 PASSING CRANBROOK ROAD PROCEED ALONG CRANBOOK ROAD AND PASS ZILUNGISELE PRIOMARY SCHOOL AND MGIGIMBE PRIMARY SCHOOL BOTH ON THE LEFT AND AT CRANBROOK PICK AND DROP PASSENGERS AND RETURN TO STANGER TAXI RANK ON THE SAME ROUTE.
- 12.11 FROM STANGER TAXI RANK RIGHT INTO BALCOMB STREET LEFT INTO GLEDOMILL ROAD, TURN RIGHT INTO KING SHAKA ROAD PROCEED ALONG DOESBURGH ROAD, TURN LEFT TO P10 PASS SHAKAMBULA PASS EMPUMELELO CLINIC LEFT INTO DORINGKOP DROP AND PICK UP PASSENGERS AND RETURN ON TO STANGER TAXI RANK ON THE SAME ROUTE.
- 12.12 FROM STANGER TAXI RANK, RIGHT BALCOMBE STREET, TURN LEFT TO CHIEF ALBERT LUTHULI STREET PROCEED PASSING STANGER POLICE STATION, TURN RIGHT TO R102 PROCEED ALONG R102, TURN RIGHT ON COMPENSATION ROAD PROCEED TO DRIEFONTEIN TAXI RANK DROP AND PICK UP PASSENGERS AND RETURN TO STANGER TAXI RANK ON THE SAME ROUTE.



LGKZNG06-2017-MAY

REGION: ALL

12.13	FROM STANGER TAXI RANK TURN LEFT TO BALCOMB STREET TURN RIGHT TO GLEDOW MILL TURN LEFT TO R102 NORTH, PROCEED STRAIGHT UNTIL TURN LEFT TO R34 TURN RIGHT TO UNNAMED ROAD AFTER MAXWELL TURN RIGHT TO COMMERCIAL ROAD AND TURN RIGHT INTO EMPANGENI B RANK. DROP OF AND PICK UP PASSENGERS AND RETURN TO STANGER TAXI RANK ON THE SAME ROUTE.
12.14	FROM STANGER TAXI RANK TURN LEFT TO BALCOMB TURN, RIGHT TO GLEDOW MILL ROAD, LEFT TO R102 TURN RIGHT TO JOIN R74 PROCEED STRAIGHT UNTIL YOU JOIN N2 SOUTH FREEWAY PROCEED AND TURN TO THE FIRST LEFT TURN OFF, TURN RIGHT TO D226 AND CROSS OVER N2 FREEWAY, TURN TO THE FIRST RIGHT PALM LAND PASSING B&B TO ETHEMBENI TWO DROP OFF AND PICK UP PASSENGERS AND RETURN TO STANGER TAXI RANK ON THE SAME ROUTE
12.15	FROM STANGER TAXI RANK TURN LEFT TO BALCOMB STREET TURN RIGHT INTO GLEDOW MILL ROAD CROSS R102 THEN PROCEED ALONG GLEDOW MILL ROAD PASSING GLEDOW SUGAR MILL DROP OFF PASSENGERS TO GLEDOW MINI MARKET AND DROP OFF AND PICK UP PASSENGERS PROCEED TO GLEDOW MILL MINI MARKET AND DROP OFF AND PICK UP PASSENGERS AND RETURN TO STANGER TAXI RANK IN THE SAME ROUTE.
12.16	FROM STANGER TAXI RANK TURN LEFT INTO BELCOMB STREET TURN LEFT INTO GLEDOW MILL ROUTE, RIGHT INTO KING SHAKA STREET LEFT INTO R74, PROCEED AND TURN LEFT INTO DURBAN STREET INTO GREYTOWN TAXI RANK DROP OFF AND PICK UP PASSENGERS RETURN TO STANGER TAXI RANK ON THE SAME ROUTE.
12.17	FROM STANGER TAXI RANK TURN INTO BALCOMB STREET TURN LEFT INTO CHIEF ALBERT STREET PASSING STANGER POLICE STATIONTURN RIGHT TO JOIN R102 PASSING NONHLEVU HIGH SCHOOL AT GROUTVILLE DROP OFF AND PICK UP PASSENGER AND TURN RIGHT TO D393 AT GROUTVILLE DROP OFF AND PICK UP PASSENGERS AND RETURN TO STANGER TAXI RANK ON THE SAME ROUTE.
12.18	FROM STANGER TAXI RANK TURN RIGHT TO BALCOMB STREET AND LEFT TO ALBERT LUTHULI STREET JOIN R102 PROCEED AND TURN RIGHT TO NOKUKHANYA LUTHULI STREET PASS LUTHULI MUSEUM, TURN LEFT AT THE T JUNCTION PASS THE GRAVE YARD AT MELANDA TO DROP OF AND PICK UP PASSENGERS AND RETURN TO STANGER TAXI RANK ON THE SAME ROUTE.
12.19	FROM STANGER TAXI RANK RIGHT INTO BALCOMB STREET LEFT INTO GLEDMILL ROAD, TURN RIGHT INTO KING SHAKA PROCEED INTO DOESBURG ROAD, LEFT INTO LINDELANI ROAD DROP OFF AND PICK UP PASSENGERS AND RETURN TO STANGER TAXI RANK ON THE SAME ROUTE.
12.20	FROM STANGER TAXI RANK LEFT ONTO BALCOMB STREET TURN RIGHT INTO GLEDOW MILL ROAD LEFT INTO R102 RIGHT INTO R74 PROCEED TO JOIN N2 NORTH FREEWAY PASS MTHUNZINI TOLL PLAZA, PROCEED UNTIL TURN RIGHT TO JOIN TO JOIN R618 TURN LEFT TO INYATHI ROAD AND TURN RIGHT INTO MTUBATUBA TAXI RANK, DROP OFF AND PICK UP RETURN TO STANGER TAXI RANK ON THE SAME ROUTE.
12.21	FROM STANGER TAXI RANK LEFT BALCOMB STREET, TURN RIGHT TO GLEDOW MILL ROAD TURN RIGHT TO R102 TURN RIGHT INTO NEW GEELERLAND AND DROP OFF AND PICK UP PASSENGERS AND RETURN TO STANGER TYAXI RANK ON THE SAME ROUTE.
12.22	FROM STANGER TAXI RANK TURN INTO BALCOMB STREET TURN LEFT INTO CHIEF ALBERT STREET PASSING STANGER POLICE STATION TURN INTO R102 TURN RIGHT INTO CEMETERY ROAD PROCEED TO NKOBONGO TOWNSHIP DROP OFF AND PICK UP PASSENGER AND RETURN TO STQANGER TAXI RANK ON THE SAME route.
12.23	FROM STANGER TAXI RANK TURN RIGHT TO BALCOMB STREET TURN LEFT INTO CHIEF ALBERT STREET PROCEED STANGER PASSING POLICE STATION JOIN R102 TURN RIGHT AT GLEDOW CROSSING AND TURN RIGHT INTO NTSHAWINI AREA THEN LEFT AT MAGANGA COTTAGE TO DROP AND PICK PASSENGERS AND RETURN TO STANGER TAXI RANK ON THE SAME.
12.24	FROM STANGER TAXI RANK TURN INTO BALCOMB STREET TURN RIGHT GELDOW MILL ROAD, TURN LEFT INTO R102, TURN LEFT TO DARNALL ROAD, TURN LEFT AND PROCEED NYATHIKAZI PROCEED TO NYATHIKAZI DROP OFF AND PICK UP PASSENGER AND RETURN TO STANGER TAXI RANK ON THE SAME ROUTE
12.25	FROM STANGER TAXI RANK LEFT TO BALCOMB STREET TURN LEFT TO GLEDOW MILL ROAD, TURN RIGHT TO KING SHAKA ROAD PROCEED ALONG DOESBURG ROAD TURN LEFT TO SANSOSI PICK UP AND DROP OFF PASSENGERS AND RETURN TO STANGER TAXI RANK ON THE SAME ROUTE.
12.26	FROM STANGER TAXI RANK TURN INTO BALCOMB STREET TURN LEFT INTO CHIEF ALBERT STREET PASSING STANGER POLICE STATION TURN INTO R102 INTO SHAKASKRAAL CBD TURN RIGHT INTO SCHOOL ROAD PROCEED TO NKOBONGO TOWNSHIP DROP OFF AND PICK UP PASSENGER AND RETURN TO STANGER TAXI RANK ON THE SAME ROUTE.



LGKZNG06-2017-MAY

REGION: ALL

	REGION. ALL
12.27	FROM STANGER TAXI RANK TURN LEFT TO BALCOMB STREET TURN LEFT INTO GLEDOW MILL RAOD TURN RIGHT INTO KING SHAKA, TURN LEFT INTO MAHATMA GANDI ROAD TURN RIGHT INTO CATO STREET ALONG SHAKAVILLE, DROP OFF PASSENGER AND PICK UP TURN LEFT TO BAUHINIA RIGHT INTO SHAKAVILLE STREET LEFT TO SCHOOL STREET LEFT TO MDIMA RIGHT TO MAFAVUKE, RIGHT TO NOBAMBA RIGHT TO MFECANE AND DROP OFF AND PICK UP PASSENGERS AND RETURN TO STANGER TAXI RANK ON THE SAME ROUTE.
12.28	FROM STANGER TAXI RANK TURN LEFT TO BALCOMB STREET TURN RIGHT TO GLEDOW MILL ROAD PROCEED AND TURN RIGHT TO JOIN R102 ALONG R102 TURN LEFT SALT ROCK ROAD AND CROSSOVER N2 FREEWAY INTO SHEFIELD BEACH ROAD PROCEED SHEFIELD BEACH ROAD DROP OFF PASSENGERS PASSING CBD TO BP GARAGE TO SHEFIELD BEACH DROP OFF AND PICK UP PASSENGERS AND RETURN TO STANGER TAXI RANK ON THE SAME ROUTE.
12.29	FROM STANGER TAXI RANK TURN INTO BALCOMB STREET TURN LEFT INTO CHIEF ALBERT STREET PASSING STANGER POLICE STATION TURN INTO R102 TURN RIGHT TO ZIHLABATHINI PASSING LLOYD SCHOOL TURN LEFT PROCEED TO SHOMBELA TOWNSHIP DROP OFF AND PICK UP PASSENGER AND RETURN TO STANGER TAXI RANK ON THE SAME ROUTE.
12.30	FROM STANGER TAXI RANK TURN LEFT INTO BALCOMB STREET TURN RIGHT INTO GLEDOW MILL ROAD, TURN LEFT INTO R102 PROCEED, TURN LEFT BDWOOD ROAD PASS BP GARAGE PROCEED HLOMENDLINI TOWNSHIP DROP OF AND PICK UP PASSENGERS AND RETURN TO STANGER TAXI RANK ON THE SAME ROUTE.
12.31	FROM STANGER TAXI RANK TURN INTO BALCOMB STREET TURN LEFT INTO CHIEF ALBERT LUTHULI PROCEED PASSING STANGER POLICE STATION TURN RIGHT R102 PROCEED TUR4 RIGHT TETE TOWNSHIP DROP OFF AND PICK UP PASSENGER AND RETURN TO STANGER TAXI RANK ON THE SAME ROUTE.
12.32	FROM STANGER TAXI RANK TURN LEFT TO BALCOMB STREET TURN RIGHT TO R102, TURN LEFT BEFORE PASSING GROUTVILLE HIGH SCHOOL THEN INTO D226 AT THEMBENI ONE (MJOSTY STOP) TO DROP OFF AND PICK UP PASSENGERS AND RETURN TO STANGER TAXI RANK ON THE SAME ROUTE.
12.33	FROM STANGER TAXI RANK LEFT INTO BALCOMB STREET TURN LEFT INTO CHIEF ALBERT LUTHULI STREET PROCEED PASSING STANGER POLICE STATION TURN RIGHT TO JOIN R102 TURN LEFT TINLEY MANOR ROAD PASS UNDERNEATH THE BRIDGE PROCEED STRAIGHT TO TINLEY MANOR PICK UP AND DROP OFF AND PICK UP PASSENGERS AND RETURN TO STANGER TAXI RANK ON THE SAME ROUTE.

2)

4)

6)

3)



GAZETTE

LGKZNG06-2017-MAY

REGION: ALL

Application Number: APP0084795

Applicant: MM DUMAKUDE ID NO. 7507025579084

Association: STANGER TAXI OWNERS ASSOCIATION

Existing Licence Holder: NOT APPLICABLE

Type of application: NEW OPERATING LICENCE

Vehicle Type: MINIBUS

ID NO. NOT APPLICABLE

8) **Operating Licence Number: NOTAVAILABLE**

Existing Licence Holder Address:

Gazette Number: LGKZNG06-2017-MAY

10) 1 X 15 (SEATED) + 0 (STANDING)

Applicant Address:

NOT APPLICABLE

P O BOX 3724

STANGER KWAZULU NATAL

4450

11) Region: ILEMBE

12.1 STANGER TO DARNAL.

> FROM STANGER TAXI RANK AT THE CORNER OF CATO STREET AND BALCOMB STREET, TURN LEFT INTO BALCOMB STREET, TURN RIGHT INTO GLEDOWMILL ROAD, TURN LEFT INTO R102 TURN LEFT INTO D 159 CROSS RAILWAY BRIDGE (PICK AND DROP PASSENGERS) PROCEED AND TURN RIGHT, CROSS A BRIDGE TOWARDS HULLET SUGARMILL DROP OFF AND PICK UP PASSENGERS AT THE CORNER OF NALLAH AND SAMARDEE ROAD IN DARNAL

122 STANGER TO MANDEN

> IFROM STANGER TAXI RANK AT THE CORNER OF CATO AND BALCOMB STREET, TURN LEFT INTO BALCOMB STREET, TURN RIGHT INTO GLEDOWMILL ROAD, TURN LEFT TO JOIN R102 PROCEED PASSING NEWGEUDELAND, DARNAL, ZINKWAZI, FORT PEARSON TUGELA, TURN LEFT TO JOIN D 258 PROCEED AND TURN RIGHT INTO P459 PROCEED AND TURN LEFT AT THE SET OF ROBOTS, PROCEED AND TURN LEFT INTO MANDENI TAXI RANK, DROP OFF PASSENGERS AND PICK UP PASSENGERS TO STANGER TAXI RANK USING THE SAME ROUTE.

12.3 STANGER TO PIETERMARITZBURG.

> FROM STANGER TAXI RANK RIGHT AT THE CORNER OF CATO AND BALCOMB STREET, TURN RIGHT INTO BALCOMB STREET, TURN LEFT INTO CATO STREET, TURN RIGHT INTO MAHTMA GHANDI STREET WHICH BECOMES ALBERT LUTHULI STREET, JOIN R74, PASS MAPHUMULO, PASS KRANSKOP AND PROCEED WITH R74 PROCEED AND TURN LEFT INTO R33 PROCEED PASSING SEVEN OAK, PASS NEW HANOVER PROCEED WITH R33 AND TURN LEFT TO BHAMBATHA ROAD WHICH BECOMES DR CHOTA MOTALA ROAD BECOMING CHURCH STREET TURN LEFT TO PIETERMARITZBURG TAXI RANK (DROP OFF AND PICK UP PASSENGERS TO STANGER TAXI RANK USING THE SAME ROUTE)

STANGER TO MANGUZI FROM STANGER TAXI RANK AT THE CORNER OF CATO STREET AND BALCOMB 12.4 STREET, TURN LEFT INTO BALCOMB STREET, TURN RIGHT INTO GLEDOWMILL ROAD, TURN LEFT INTO R102 PASSING MANDINI ,GINGINDLOVU AND TURN LEFT INTO R66, TURN RIGHT INTO R102 TO MTHUNZINI, PASS MTUNZINI , PASS EMPANGENI USING R102 JOIN N2 TO MTUBATUBA PASS HLUHLUWE, PASS MKHUZE, TURN RIGHT INTO P522/1 PASS JOZINI PROCEED AND TURN RIGHT INTO P55/2 PROCEED TO OPHONDWENI AND DROP OFF PASSENGERS PROCEED AND JOIN R22, PROCEED UNTIL MANGUZI THEN TURN RIGHT INTO MANGUZI TAXI RANK(DROP OFF AND PICK UP PASSENGERS AND BACK TO STANGER TAXI RANK)



LGKZNG06-2017-MAY

REGION: ALL

- STANGER TO BALLITO BAY FROM STANGER TAXI RANK AT THE CORNER OF CATO AND BALCOMB STREET, TURN LEFT INTO BALCOMB STREET, TURN RIGHT INTO GLEDOWMILL ROAD, TURN RIGHT INTO R102 PASS NTSHAWINI, MELLVILLE, GROUTVILLE START PICKING UP AND DROPPING OFF AT ETETE PROCEED TO SHAKASKRAAL RAILWAY STATION (PICK AND DROP) PROCEED AND TURN LEFT INTO SALT ROCK ROAD CROSS N2 FREEWAY PROCEED PASS SIZANI SCHOOL, PASS SHELL GARAGE, PASS SALT ROCK HOTEL, JOIN DOLPHIN CRESCENT ROAD, JOIN OCEAN DRIVE, JOIN DOLPHIN CRESCENT PROCEED AND TURN RIGHT INTO COMPENSATION BEACH BOULEVARD ROAD PROCEED AND TURN INTO TAXI STOP NEXT TO SPAR (DROP OFF AND PICK UP PASSENGERS), RETURN USING COMPENSATION BEACH ROAD, TURN LEFT TO JOIN HAWKINS ROAD, LEFT INTO BALLITO DRIVE PASS CALTEX GARAGE PROCEED TO A TRAFFIC CIRCLE AND TURN LEFT INTO BALLITO BUSINESS PARK (DROP OFF AND PICK UP PASSENGERS) RETURN TO STANGER TAXI RANK USING BALLITO DRIVE TURN LEFT TO JOIN N2 PROCEED TURN LEFT TO JOIN SALT ROCK ROAD, TURN RIGHT TO JOIN R102 PASS UMHLALI POLICE STATION, PASS STANGER POLICE STATION JOIN ALBERT LUTHULI STREET, TURN RIGHT INTO BALCOMB STREET AND TURN LEFT INTO STANGER TAXI RANK (DROP OFF AND PICK UP PASSENGERS).
- 12.6 FROM STANGER TAXI RANK TURN LEFT INTO BELCOMB STREET TURN LEFT TO GLEDOW MILL TURN RIGHT INTO KING SHAKA STREET TURN LEFT INTO R74 PASS STANGER KEARSENEY, DROP OFF PASSENGERS PASS KWANYONGO SPAZA SHOP AT MADUNDUBE AND DROP OF PASSENGERS TURN LEFT TO GLENDALE ROAD PASSING NYASENI STORE TO EMKHAMBINI STOP AT MADUNDUBE, DROP OFF AND PICK UP AT RETURN TO STANGER TAXI RANK ON THE SAME ROUTE.
- 12.7 .STANGER TO BALLITO BAY.

FROM STANGER TAXI RANK AT THE CORNER OF CATO AND BALCOMB STREET, TURN LEFT INTO BALCOMB STREET, TURN RIGHT INTO GLEDOWMILL ROAD, TURN RIGHT INTO R102 PASS NTSHAWINI, MELLVILLE, GROUTVILLE START PICKING UP AND DROPPING OFF AT ETETE PROCEED TO SHAKASKRAAL RAILWAY STATION (PICK AND DROP) PROCEED AND TURN LEFT INTO SALT ROCK ROAD CROSS N2 FREEWAY PROCEED PASS SIZANI SCHOOL, PASS SHELL GARAGE, PASS SALT ROCK HOTEL, JOIN DOLPHIN CRESCENT ROAD, JOIN OCEAN DRIVE, JOIN DOLPHIN CRESCENT PROCEED AND TURN RIGHT INTO COMPENSATION BEACH BOULEVARD ROAD PROCEED AND TURN INTO TAXI STOP NEXT TO SPAR (DROP OFF AND PICK UP PASSENGERS), RETURN USING COMPENSATION BEACH ROAD, TURN LEFT TO JOIN HAWKINS ROAD, LEFT INTO BALLITO DRIVE PASS CALTEX GARAGE PROCEED TO A TRAFFIC CIRCLE AND TURN LEFT INTO BALLITO BUSINESS PARK (DROP OFF AND PICK UP PASSENGERS) RETURN TO STANGER TAXI RANK USING BALLITO DRIVE TURN LEFT TO JOIN N2 PROCEED TURN LEFT TO JOIN SALT ROCK ROAD, TURN RIGHT TO JOIN R102 PASS UMHLALI POLICE STATION, PASS STANGER POLICE STATION JOIN ALBERT LUTHULI STREET, TURN RIGHT INTO BALCOMB STREET AND TURN LEFT INTO STANGER TAXI RANK (DROP OFF AND PICK UP PASSENGERS).

- 12.8 FROM STANGER TAXI RANK TURN LEFT INTO BALCOMB STREET, RIGHT INTO GLEDOW MILL ROAD TURN LEFT INTO R102 TURN RIGHT INTO R74 PROCEED TO BLYTHEDALE BEACH TO DROP OFF AND PICK UP PASSENGERS AND RETURN TO STANGER TAXI RANK ON THE SAMEROUTE.
- 12.9 FROM STANGER TAXI RANK, TURN RIGHT INTO GLEDOW MILL ROAD, TURN RIGHT INTO R102
 PROCEED ALONG R102,, TURN LEFT AND PASS GROUTVILLE CLINIC PASS ALDENVILLE PRIMARY
 SCHOOL PASS THE CHARLOTEDALE RAILWAY STATION, TURN LEFT TO CHARLOTEDALE INFORMAL
 SETTELMENT, PICK UP AND DROP PASSENGERS AND RETURN TO STANGER TAXI RANK ON THE SAME
 ROUTE.
- 12.10 FROM STANGER TAXI RANK RIGHT TO BALCOMB STREET LEFT TO CHIEF ALBERT STREET PROCEED PASSING STANGER POLICE STATION, TURN RIGHT TO R102 PASSING CRANBROOK ROAD PROCEED ALONG CRANBOOK ROAD AND PASS ZILUNGISELE PRIOMARY SCHOOL AND MGIGIMBE PRIMARY SCHOOL BOTH ON THE LEFT AND AT CRANBROOK PICK AND DROP PASSENGERS AND RETURN TO STANGER TAXI RANK ON THE SAME ROUTE.
- 12.11 FROM STANGER TAXI RANK RIGHT INTO BALCOMB STREET LEFT INTO GLEDOMILL ROAD, TURN RIGHT INTO KING SHAKA ROAD PROCEED ALONG DOESBURGH ROAD, TURN LEFT TO P10 PASS SHAKAMBULA PASS EMPUMELELO CLINIC LEFT INTO DORINGKOP DROP AND PICK UP PASSENGERS AND RETURN ON TO STANGER TAXI RANK ON THE SAME ROUTE.
- 12.12 FROM STANGER TAXI RANK, RIGHT BALCOMBE STREET, TURN LEFT TO CHIEF ALBERT LUTHULI STREET PROCEED PASSING STANGER POLICE STATION, TURN RIGHT TO R102 PROCEED ALONG R102, TURN RIGHT ON COMPENSATION ROAD PROCEED TO DRIEFONTEIN TAXI RANK DROP AND PICK UP PASSENGERS AND RETURN TO STANGER TAXI RANK ON THE SAME ROUTE.



LGKZNG06-2017-MAY

12.13	FROM STANGER TAXI RANK TURN LEFT TO BALCOMB STREET TURN RIGHT TO GLEDOW MILL TURN LEFT TO R102 NORTH, PROCEED STRAIGHT UNTIL TURN LEFT TO R34 TURN RIGHT TO UNNAMED ROAD AFTER MAXWELL TURN RIGHT TO COMMERCIAL ROAD AND TURN RIGHT INTO EMPANGENI B RANK. DROP OF AND PICK UP PASSENGERS AND RETURN TO STANGER TAXI RANK ON THE SAME ROUTE.
12.14	FROM STANGER TAXI RANK TURN LEFT TO BALCOMB TURN, RIGHT TO GLEDOW MILL ROAD, LEFT TO R102 TURN RIGHT TO JOIN R74 PROCEED STRAIGHT UNTIL YOU JOIN N2 SOUTH FREEWAY PROCEED AND TURN TO THE FIRST LEFT TURN OFF, TURN RIGHT TO D226 AND CROSS OVER N2 FREEWAY, TURN TO THE FIRST RIGHT PALM LAND PASSING B&B TO ETHEMBENI TWO DROP OFF AND PICK UP PASSENGERS AND RETURN TO STANGER TAXI RANK ON THE SAME ROUTE
12.15	FROM STANGER TAXI RANK TURN LEFT TO BALCOMB STREET TURN RIGHT INTO GLEDOW MILL ROAD CROSS R102 THEN PROCEED ALONG GLEDOW MILL ROAD PASSING GLEDOW SUGAR MILL DROP OFF PASSENGERS TO GLEDOW MINI MARKET AND DROP OFF AND PICK UP PASSENGERS PROCEED TO GLEDOW MILL MINI MARKET AND DROP OFF AND PICK UP PASSENGERS AND RETURN TO STANGER TAXI RANK IN THE SAME ROUTE.
12.16	FROM STANGER TAXI RANK TURN LEFT INTO BELCOMB STREET TURN LEFT INTO GLEDOW MILL ROUTE, RIGHT INTO KING SHAKA STREET LEFT INTO R74, PROCEED AND TURN LEFT INTO DURBAN STREET INTO GREYTOWN TAXI RANK DROP OFF AND PICK UP PASSENGERS RETURN TO STANGER TAXI RANK ON THE SAME ROUTE.
12.17	FROM STANGER TAXI RANK TURN INTO BALCOMB STREET TURN LEFT INTO CHIEF ALBERT STREET PASSING STANGER POLICE STATIONTURN RIGHT TO JOIN R102 PASSING NONHLEVU HIGH SCHOOL AT GROUTVILLE DROP OFF AND PICK UP PASSENGER AND TURN RIGHT TO D393 AT GROUTVILLE DROP OFF AND PICK UP PASSENGERS AND RETURN TO STANGER TAXI RANK ON THE SAME ROUTE.
12.18	FROM STANGER TAXI RANK TURN RIGHT TO BALCOMB STREET AND LEFT TO ALBERT LUTHULI STREET JOIN R102 PROCEED AND TURN RIGHT TO NOKUKHANYA LUTHULI STREET PASS LUTHULI MUSEUM, TURN LEFT AT THE T JUNCTION PASS THE GRAVE YARD AT MELANDA TO DROP OF AND PICK UP PASSENGERS AND RETURN TO STANGER TAXI RANK ON THE SAME ROUTE.
12.19	FROM STANGER TAXI RANK RIGHT INTO BALCOMB STREET LEFT INTO GLEDMILL ROAD, TURN RIGHT INTO KING SHAKA PROCEED INTO DOESBURG ROAD, LEFT INTO LINDELANI ROAD DROP OFF AND PICK UP PASSENGERS AND RETURN TO STANGER TAXI RANK ON THE SAME ROUTE.
12.20	FROM STANGER TAXI RANK LEFT ONTO BALCOMB STREET TURN RIGHT INTO GLEDOW MILL ROAD LEFT INTO R102 RIGHT INTO R74 PROCEED TO JOIN N2 NORTH FREEWAY PASS MTHUNZINI TOLL PLAZA, PROCEED UNTIL TURN RIGHT TO JOIN TO JOIN R618 TURN LEFT TO INYATHI ROAD AND TURN RIGHT INTO MTUBATUBA TAXI RANK, DROP OFF AND PICK UP RETURN TO STANGER TAXI RANK ON THE SAME ROUTE.
12.21	FROM STANGER TAXI RANK LEFT BALCOMB STREET, TURN RIGHT TO GLEDOW MILL ROAD TURN RIGHT TO R102 TURN RIGHT INTO NEW GEELERLAND AND DROP OFF AND PICK UP PASSENGERS AND RETURN TO STANGER TYAXI RANK ON THE SAME ROUTE.
12.22	FROM STANGER TAXI RANK TURN INTO BALCOMB STREET TURN LEFT INTO CHIEF ALBERT STREET PASSING STANGER POLICE STATION TURN INTO R102 TURN RIGHT INTO CEMETERY ROAD PROCEED TO NKOBONGO TOWNSHIP DROP OFF AND PICK UP PASSENGER AND RETURN TO STQANGER TAXI RANK ON THE SAME route.
12.23	FROM STANGER TAXI RANK TURN RIGHT TO BALCOMB STREET TURN LEFT INTO CHIEF ALBERT STREET PROCEED STANGER PASSING POLICE STATION JOIN R102 TURN RIGHT AT GLEDOW CROSSING AND TURN RIGHT INTO NTSHAWINI AREA THEN LEFT AT MAGANGA COTTAGE TO DROP AND PICK PASSENGERS AND RETURN TO STANGER TAXI RANK ON THE SAME.
12.24	FROM STANGER TAXI RANK TURN INTO BALCOMB STREET TURN RIGHT GELDOW MILL ROAD, TURN LEFT INTO R102, TURN LEFT TO DARNALL ROAD, TURN LEFT AND PROCEED NYATHIKAZI PROCEED TO NYATHIKAZI DROP OFF AND PICK UP PASSENGER AND RETURN TO STANGER TAXI RANK ON THE SAME ROUTE
12.25	FROM STANGER TAXI RANK LEFT TO BALCOMB STREET TURN LEFT TO GLEDOW MILL ROAD, TURN RIGHT TO KING SHAKA ROAD PROCEED ALONG DOESBURG ROAD TURN LEFT TO SANSOSI PICK UP AND DROP OFF PASSENGERS AND RETURN TO STANGER TAXI RANK ON THE SAME ROUTE.
12.26	FROM STANGER TAXI RANK TURN INTO BALCOMB STREET TURN LEFT INTO CHIEF ALBERT STREET PASSING STANGER POLICE STATION TURN INTO R102 INTO SHAKASKRAAL CBD TURN RIGHT INTO SCHOOL ROAD PROCEED TO NKOBONGO TOWNSHIP DROP OFF AND PICK UP PASSENGER AND RETURN TO STANGER TAXI RANK ON THE SAME ROUTE.



LGKZNG06-2017-MAY

REGION. ALL
FROM STANGER TAXI RANK TURN LEFT TO BALCOMB STREET TURN LEFT INTO GLEDOW MILL RAOD TURN RIGHT INTO KING SHAKA, TURN LEFT INTO MAHATMA GANDI ROAD TURN RIGHT INTO CATO STREET ALONG SHAKAVILLE, DROP OFF PASSENGER AND PICK UP TURN LEFT TO BAUHINIA RIGHT INTO SHAKAVILLE STREET LEFT TO SCHOOL STREET LEFT TO MDIMA RIGHT TO MAFAVUKE, RIGHT TO NOBAMBA RIGHT TO MFECANE AND DROP OFF AND PICK UP PASSENGERS AND RETURN TO STANGER TAXI RANK ON THE SAME ROUTE.
FROM STANGER TAXI RANK TURN LEFT TO BALCOMB STREET TURN RIGHT TO GLEDOW MILL ROAD PROCEED AND TURN RIGHT TO JOIN R102 ALONG R102 TURN LEFT SALT ROCK ROAD AND CROSSOVER N2 FREEWAY INTO SHEFIELD BEACH ROAD PROCEED SHEFIELD BEACH ROAD DROP OFF PASSENGERS PASSING CBD TO BP GARAGE TO SHEFIELD BEACH DROP OFF AND PICK UP PASSENGERS AND RETURN TO STANGER TAXI RANK ON THE SAME ROUTE.
FROM STANGER TAXI RANK TURN INTO BALCOMB STREET TURN LEFT INTO CHIEF ALBERT STREET PASSING STANGER POLICE STATION TURN INTO R102 TURN RIGHT TO ZIHLABATHINI PASSING LLOYD SCHOOL TURN LEFT PROCEED TO SHOMBELA TOWNSHIP DROP OFF AND PICK UP PASSENGER AND RETURN TO STANGER TAXI RANK ON THE SAME ROUTE.
FROM STANGER TAXI RANK TURN LEFT INTO BALCOMB STREET TURN RIGHT INTO GLEDOW MILL ROAD, TURN LEFT INTO R102 PROCEED, TURN LEFT BDWOOD ROAD PASS BP GARAGE PROCEED HLOMENDLINI TOWNSHIP DROP OF AND PICK UP PASSENGERS AND RETURN TO STANGER TAXI RANK ON THE SAME ROUTE.
FROM STANGER TAXI RANK TURN INTO BALCOMB STREET TURN LEFT INTO CHIEF ALBERT LUTHULI PROCEED PASSING STANGER POLICE STATION TURN RIGHT R102 PROCEED TUR4 RIGHT TETE TOWNSHIP DROP OFF AND PICK UP PASSENGER AND RETURN TO STANGER TAXI RANK ON THE SAME ROUTE.
FROM STANGER TAXI RANK TURN LEFT TO BALCOMB STREET TURN RIGHT TO R102, TURN LEFT BEFORE PASSING GROUTVILLE HIGH SCHOOL THEN INTO D226 AT THEMBENI ONE (MJOSTY STOP) TO DROP OFF AND PICK UP PASSENGERS AND RETURN TO STANGER TAXI RANK ON THE SAME ROUTE.
FROM STANGER TAXI RANK LEFT INTO BALCOMB STREET TURN LEFT INTO CHIEF ALBERT LUTHULI STREET PROCEED PASSING STANGER POLICE STATION TURN RIGHT TO JOIN R102 TURN LEFT TINLEY MANOR ROAD PASS UNDERNEATH THE BRIDGE PROCEED STRAIGHT TO TINLEY MANOR PICK UP AND DROP OFF AND PICK UP PASSENGERS AND RETURN TO STANGER TAXI RANK ON THE SAME ROUTE.



LGKZNG06-2017-MAY

REGION: ALL

1) Application Number: APP0084796

Applicant: MM DUMAKUDE ID NO. 7507025579084

Association: STANGER TAXI OWNERS ASSOCIATION

5) Existing Licence Holder: NOT APPLICABLE

ID NO. NOT APPLICABLE

2) Gazette Number: LGKZNG06-2017-MAY

4) Applicant Address: P O BOX 3724 STANGER KWAZULU NATAL 4450

6) Existing Licence Holder Address:

NOT APPLICABLE

7) Type of application: NEW OPERATING LICENCE

9) Vehicle Type: MINIBUS

8) Operating Licence Number: NOTAVAILABLE

10) 1 X 15 (SEATED) + 0 (STANDING)

11) Region: ILEMBE

- 12.1 ROUTE 1.STANGER TO DARNALFROM STANGER TAXI RANK AT THE CORNER OF CATO STREET AND BALCOMB STREET, TURN LEFT INTO BALCOMB STREET, TURN RIGHT INTO GLEDOWMILL ROAD, TURN LEFT INTO R102 TURN LEFT INTO D 159 CROSS RAILWAY BRIDGE (PICK AND DROP PASSENGERS) PROCEED AND TURN RIGHT, CROSS A BRIDGE TOWARDS HULLET SUGARMILL DROP OFF AND PICK UP PASSENGERS AT THE CORNER OF NALLAH AND SAMARDEE ROAD IN DARNAL.
- ROUTE 2.STANGER TO MANDENIFROM STANGER TAXI RANK AT THE CORNER OF CATO AND BALCOMB STREET, TURN LEFT INTO BALCOMB STREET, TURN RIGHT INTO GLEDOWMILL ROAD, TURN LEFT TO JOIN R102 PROCEED PASSING NEWGEUDELAND, DARNAL, ZINKWAZI, FORT PEARSON TUGELA, TURN LEFT TO JOIN D 258 PROCEED AND TURN RIGHT INTO P459 PROCEED AND TURN LEFT AT THE SET OF ROBOTS, PROCEED AND TURN LEFT INTO MANDENI TAXI RANK, DROP OFF PASSENGERS AND PICK UP PASSENGERS TO STANGER TAXI RANK USING THE SAME ROUTE.
- 12.3 ROUTE 3.STANGER TO PIETERMARITZBURGFROM STANGER TAXI RANK RIGHT AT THE CORNER OF CATO AND BALCOMB STREET, TURN RIGHT INTO BALCOMB STREET, TURN LEFT INTO CATO STREET, TURN RIGHT INTO MAHTMA GHANDI STREET WHICH BECOMES ALBERT LUTHULI STREET, JOIN R74, PASS MAPHUMULO, PASS KRANSKOP AND PROCEED WITH R74 PROCEED AND TURN LEFT INTO R33 PROCEED PASSING SEVEN OAK, PASS NEW HANOVER PROCEED WITH R33 AND TURN LEFT TO BHAMBATHA ROAD WHICH BECOMES DR CHOTA MOTALA ROAD BECOMING CHURCH STREET TURN LEFT TO PIETERMARITZBURG TAXI RANK (DROP OFF AND PICK UP PASSENGERS TO STANGER TAXI RANK USING THE SAME ROUTE.)
- STANGER TO MANGUZI FROM STANGER TAXI RANK AT THE CORNER OF CATO STREET AND BALCOMB STREET, TURN LEFT INTO BALCOMB STREET, TURN RIGHT INTO GLEDOWMILL ROAD, TURN LEFT INTO R102 PASSING MANDINI, GINGINDLOVU AND TURN LEFT INTO R66, TURN RIGHT INTO R102 TO MTHUNZINI, PASS MTUNZINI, PASS EMPANGENI USING R102 JOIN N2 TO MTUBATUBA PASS HLUHLUWE, PASS MKHUZE, TURN RIGHT INTO P55/2 PROCEED TO OPHONDWENI AND DROP OFF PASSENGERS PROCEED AND JOIN R22, PROCEED UNTIL MANGUZI THEN TURN RIGHT INTO MANGUZI TAXI RANK (DROP OFF AND PICK UP PASSENGERS AND BACK TO STANGER TAXI RANK)
- STANGER TO BALLITO BAY FROM STANGER TAXI RANK AT THE CORNER OF CATO AND BALCOMB STREET, TURN LEFT INTO BALCOMB STREET, TURN RIGHT INTO GLEDOWMILL ROAD, TURN RIGHT INTO R102 PASS NTSHAWINI, MELLVILLE, GROUTVILLE START PICKING UP AND DROPPING OFF AT ETETE PROCEED TO SHAKASKRAAL RAILWAY STATION (PICK AND DROP) PROCEED AND TURN LEFT INTO SALT ROCK ROAD CROSS N2 FREEWAY PROCEED PASS SIZANI SCHOOL, PASS SHELL GARAGE, PASS SALT ROCK HOTEL, JOIN DOLPHIN CRESCENT ROAD, JOIN OCEAN DRIVE, JOIN DOLPHIN CRESCENT PROCEED AND TURN RIGHT INTO COMPENSATION BEACH BOULEVARD ROAD PROCEED AND TURN INTO TAXI STOP NEXT TO SPAR (DROP OFF AND PICK UP PASSENGERS), RETURN USING COMPENSATION BEACH ROAD, TURN LEFT TO JOIN HAWKINS ROAD, LEFT INTO BALLITO DRIVE PASS CALTEX GARAGE PROCEED TO A TRAFFIC CIRCLE AND TURN LEFT INTO BALLITO BUSINESS PARK (DROP OFF AND PICK UP PASSENGERS) RETURN TO STANGER TAXI RANK USING BALLITO DRIVE TURN LEFT TO JOIN N2 PROCEED TURN LEFT TO JOIN SALT ROCK ROAD, TURN RIGHT TO JOIN R102 PASS UMHLALI POLICE STATION, PASS STANGER POLICE STATION JOIN ALBERT LUTHULI STREET, TURN RIGHT INTO BALCOMB STREET AND TURN LEFT INTO STANGER TAXI RANK (DROP OFF AND PICK UP PASSENGERS).



LGKZNG06-2017-MAY

	REGION. ALL
12.6	FROM STANGER TAXI RANK TURN LEFT INTO BELCOMB STREET TURN LEFT TO GLEDOW MILL TURN RIGHT INTO KING SHAKA STREET TURN LEFT INTO R74 PASS STANGER KEARSENEY, DROP OFF PASSENGERS PASS KWANYONGO SPAZA SHOP AT MADUNDUBE AND DROP OF PASSENGERS TURN LEFT TO GLENDALE ROAD PASSING NYASENI STORE TO EMKHAMBINI STOP AT MADUNDUBE, DROP OFF AND PICK UP AT RETURN TO STANGER TAXI RANK ON THE SAME ROUTE.
12.7	ROUTE 5.STANGER TO BALLITO BAYFROM STANGER TAXI RANK AT THE CORNER OF CATO AND BALCOMB STREET, TURN LEFT INTO BALCOMB STREET, TURN RIGHT INTO GLEDOWMILL ROAD, TURN RIGHT INTO R102 PASS NTSHAWINI, MELLVILLE, GROUTVILLE START PICKING UP AND DROPPING OFF AT ETETE PROCEED TO SHAKASKRAAL RAILWAY STATION (PICK AND DROP) PROCEED AND TURN LEFT INTO SALT ROCK ROAD CROSS N2 FREEWAY PROCEED PASS SIZANI SCHOOL, PASS SHELL GARAGE, PASS SALT ROCK HOTEL, JOIN DOLPHIN CRESCENT ROAD, JOIN OCEAN DRIVE, JOIN DOLPHIN CRESCENT PROCEED AND TURN RIGHT INTO COMPENSATION BEACH BOULEVARD ROAD PROCEED AND TURN INTO TAXI STOP NEXT TO SPAR (DROP OFF AND PICK UP PASSENGERS), RETURN USING COMPENSATION BEACH ROAD, TURN LEFT TO JOIN HAWKINS ROAD, LEFT INTO BALLITO DRIVE PASS CALTEX GARAGE PROCEED TO A TRAFFIC CIRCLE AND TURN LEFT INTO BALLITO DRIVESS PARK (DROP OFF AND PICK UP PASSENGERS) RETURN TO STANGER TAXI RANK USING BALLITO DRIVE TURN LEFT TO JOIN N2 PROCEED TURN LEFT TO JOIN SALT ROCK ROAD, TURN RIGHT TO JOIN R102 PASS UMHLALI POLICE STATION, PASS STANGER POLICE STATION JOIN ALBERT LUTHULI STREET, TURN RIGHT INTO BALCOMB STREET AND TURN LEFT INTO STANGER TAXI RANK (DROP OFF AND PICK UP PASSENGERS).
12.8	FROM STANGER TAXI RANK TURN LEFT INTO BALCOMB STREET, RIGHT INTO GLEDOW MILL ROAD TURN LEFT INTO R102 TURN RIGHT INTO R74 PROCEED TO BLYTHEDALE BEACH TO DROP OFF AND PICK UP PASSENGERS AND RETURN TO STANGER TAXI RANK ON THE SAMEROUTE.
12.9	FROM STANGER TAXI RANK, TURN RIGHT INTO GLEDOW MILL ROAD, TURN RIGHT INTO R102 PROCEED ALONG R102,, TURN LEFT AND PASS GROUTVILLE CLINIC PASS ALDENVILLE PRIMARY SCHOOL PASS THE CHARLOTEDALE RAILWAY STATION, TURN LEFT TO CHARLOTEDALE INFORMAL SETTELMENT, PICK UP AND DROP PASSENGERS AND RETURN TO STANGER TAXI RANK ON THE SAME ROUTE.
12.10	FROM STANGER TAXI RANK RIGHT TO BALCOMB STREET LEFT TO CHIEF ALBERT STREET PROCEED PASSING STANGER POLICE STATION, TURN RIGHT TO R102 PASSING CRANBROOK ROAD PROCEED ALONG CRANBOOK ROAD AND PASS ZILUNGISELE PRIOMARY SCHOOL AND MGIGIMBE PRIMARY SCHOOL BOTH ON THE LEFT AND AT CRANBROOK PICK AND DROP PASSENGERS AND RETURN TO STANGER TAXI RANK ON THE SAME ROUTE.
12.11	FROM STANGER TAXI RANK RIGHT INTO BALCOMB STREET LEFT INTO GLEDOMILL ROAD, TURN RIGHT INTO KING SHAKA ROAD PROCEED ALONG DOESBURGH ROAD, TURN LEFT TO P10 PASS SHAKAMBULA PASS EMPUMELELO CLINIC LEFT INTO DORINGKOP DROP AND PICK UP PASSENGERS AND RETURN ON TO STANGER TAXI RANK ON THE SAME ROUTE.
12.12	FROM STANGER TAXI RANK, RIGHT BALCOMBE STREET, TURN LEFT TO CHIEF ALBERT LUTHULI STREET PROCEED PASSING STANGER POLICE STATION, TURN RIGHT TO R102 PROCEED ALONG R102, TURN RIGHT ON COMPENSATION ROAD PROCEED TO DRIEFONTEIN TAXI RANK DROP AND PICK UP PASSENGERS AND RETURN TO STANGER TAXI RANK ON THE SAME ROUTE.
12.13	FROM STANGER TAXI RANK TURN LEFT TO BALCOMB STREET TURN RIGHT TO GLEDOW MILL TURN LEFT TO R102 NORTH, PROCEED STRAIGHT UNTIL TURN LEFT TO R34 TURN RIGHT TO UNNAMED ROAD AFTER MAXWELL TURN RIGHT TO COMMERCIAL ROAD AND TURN RIGHT INTO EMPANGENI B RANK. DROP OF AND PICK UP PASSENGERS AND RETURN TO STANGER TAXI RANK ON THE SAME ROUTE.
12.14	FROM STANGER TAXI RANK TURN LEFT TO BALCOMB TURN, RIGHT TO GLEDOW MILL ROAD, LEFT TO R102 TURN RIGHT TO JOIN R74 PROCEED STRAIGHT UNTIL YOU JOIN N2 SOUTH FREEWAY PROCEED AND TURN TO THE FIRST LEFT TURN OFF, TURN RIGHT TO D226 AND CROSS OVER N2 FREEWAY, TURN TO THE FIRST RIGHT PALM LAND PASSING B&B TO ETHEMBENI TWO DROP OFF AND PICK UP PASSENGERS AND RETURN TO STANGER TAXI RANK ON THE SAME ROUTE
12.15	FROM STANGER TAXI RANK TURN LEFT TO BALCOMB STREET TURN RIGHT INTO GLEDOW MILL ROAD CROSS R102 THEN PROCEED ALONG GLEDOW MILL ROAD PASSING GLEDOW SUGAR MILL DROP OFF PASSENGERS TO GLEDOW MINI MARKET AND DROP OFF AND PICK UP PASSENGERS PROCEED TO GLEDOW MILL MINI MARKET AND DROP OFF AND PICK UP PASSENGERS AND RETURN TO STANGER TAXI RANK IN THE SAME ROUTE.
12.16	FROM STANGER TAXI RANK TURN LEFT INTO BELCOMB STREET TURN LEFT INTO GLEDOW MILL ROUTE, RIGHT INTO KING SHAKA STREET LEFT INTO R74, PROCEED AND TURN LEFT INTO DURBAN STREET INTO GREYTOWN TAXI RANK DROP OFF AND PICK UP PASSENGERS RETURN TO STANGER TAXI RANK ON THE SAME ROUTE.



LGKZNG06-2017-MAY

12.17	FROM STANGER TAXI RANK TURN INTO BALCOMB STREET TURN LEFT INTO CHIEF ALBERT STREET PASSING STANGER POLICE STATIONTURN RIGHT TO JOIN R102 PASSING NONHLEVU HIGH SCHOOL AT GROUTVILLE DROP OFF AND PICK UP PASSENGER AND TURN RIGHT TO D393 AT GROUTVILLE DROP OFF AND PICK UP PASSENGERS AND RETURN TO STANGER TAXI RANK ON THE SAME ROUTE.
12.18	FROM STANGER TAXI RANK RIGHT INTO BALCOMB STREET LEFT INTO GLEDMILL ROAD, TURN RIGHT INTO KING SHAKA PROCEED INTO DOESBURG ROAD, LEFT INTO LINDELANI ROAD DROP OFF AND PICK UP PASSENGERS AND RETURN TO STANGER TAXI RANK ON THE SAME ROUTE.
12.19	FROM STANGER TAXI RANK LEFT ONTO BALCOMB STREET TURN RIGHT INTO GLEDOW MILL ROAD LEFT INTO R102 RIGHT INTO R74 PROCEED TO JOIN N2 NORTH FREEWAY PASS MTHUNZINI TOLL PLAZA, PROCEED UNTIL TURN RIGHT TO JOIN TO JOIN R618 TURN LEFT TO INYATHI ROAD AND TURN RIGHT INTO MTUBATUBA TAXI RANK, DROP OFF AND PICK UP RETURN TO STANGER TAXI RANK ON THE SAME ROUTE.
12.20	FROM STANGER TAXI RANK LEFT BALCOMB STREET, TURN RIGHT TO GLEDOW MILL ROAD TURN RIGHT TO R102 TURN RIGHT INTO NEW GEELERLAND AND DROP OFF AND PICK UP PASSENGERS AND RETURN TO STANGER TYAXI RANK ON THE SAME ROUTE.
12.21	FROM STANGER TAXI RANK TURN INTO BALCOMB STREET TURN LEFT INTO CHIEF ALBERT STREET PASSING STANGER POLICE STATION TURN INTO R102 TURN RIGHT INTO CEMETERY ROAD PROCEED TO NKOBONGO TOWNSHIP DROP OFF AND PICK UP PASSENGER AND RETURN TO STQANGER TAXI RANK ON THE SAME route.
12.22	FROM STANGER TAXI RANK TURN RIGHT TO BALCOMB STREET TURN LEFT INTO CHIEF ALBERT STREET PROCEED STANGER PASSING POLICE STATION JOIN R102 TURN RIGHT AT GLEDOW CROSSING AND TURN RIGHT INTO NTSHAWINI AREA THEN LEFT AT MAGANGA COTTAGE TO DROP AND PICK PASSENGERS AND RETURN TO STANGER TAXI RANK ON THE SAME.
12.23	FROM STANGER TAXI RANK TURN INTO BALCOMB STREET TURN RIGHT GELDOW MILL ROAD, TURN LEFT INTO R102, TURN LEFT TO DARNALL ROAD, TURN LEFT AND PROCEED NYATHIKAZI PROCEED TO NYATHIKAZI DROP OFF AND PICK UP PASSENGER AND RETURN TO STANGER TAXI RANK ON THE SAME ROUTE
12.24	FROM STANGER TAXI RANK LEFT TO BALCOMB STREET TURN LEFT TO GLEDOW MILL ROAD, TURN RIGHT TO KING SHAKA ROAD PROCEED ALONG DOESBURG ROAD TURN LEFT TO SANSOSI PICK UP AND DROP OFF PASSENGERS AND RETURN TO STANGER TAXI RANK ON THE SAME ROUTE.
12.25	FROM STANGER TAXI RANK TURN INTO BALCOMB STREET TURN LEFT INTO CHIEF ALBERT STREET PASSING STANGER POLICE STATION TURN INTO R102 INTO SHAKASKRAAL CBD TURN RIGHT INTO SCHOOL ROAD PROCEED TO NKOBONGO TOWNSHIP DROP OFF AND PICK UP PASSENGER AND RETURN TO STANGER TAXI RANK ON THE SAME ROUTE.
12.26	FROM STANGER TAXI RANK TURN LEFT TO BALCOMB STREET TURN LEFT INTO GLEDOW MILL RAOD TURN RIGHT INTO KING SHAKA, TURN LEFT INTO MAHATMA GANDI ROAD TURN RIGHT INTO CATO STREET ALONG SHAKAVILLE, DROP OFF PASSENGER AND PICK UP TURN LEFT TO BAUHINIA RIGHT INTO SHAKAVILLE STREET LEFT TO SCHOOL STREET LEFT TO MDIMA RIGHT TO MAFAVUKE, RIGHT TO NOBAMBA RIGHT TO MFECANE AND DROP OFF AND PICK UP PASSENGERS AND RETURN TO STANGER TAXI RANK ON THE SAME ROUTE.
12.27	FROM STANGER TAXI RANK TURN LEFT TO BALCOMB STREET TURN RIGHT TO GLEDOW MILL ROAD PROCEED AND TURN RIGHT TO JOIN R102 ALONG R102 TURN LEFT SALT ROCK ROAD AND CROSSOVER N2 FREEWAY INTO SHEFIELD BEACH ROAD PROCEED SHEFIELD BEACH ROAD DROP OFF PASSENGERS PASSING CBD TO BP GARAGE TO SHEFIELD BEACH DROP OFF AND PICK UP PASSENGERS AND RETURN TO STANGER TAXI RANK ON THE SAME ROUTE.
12.28	FROM STANGER TAXI RANK TURN INTO BALCOMB STREET TURN LEFT INTO CHIEF ALBERT STREET PASSING STANGER POLICE STATION TURN INTO R102 TURN RIGHT TO ZIHLABATHINI PASSING LLOYD SCHOOL TURN LEFT PROCEED TO SHOMBELA TOWNSHIP DROP OFF AND PICK UP PASSENGER AND RETURN TO STANGER TAXI RANK ON THE SAME ROUTE.
12.29	FROM STANGER TAXI RANK TURN LEFT INTO BALCOMB STREET TURN RIGHT INTO GLEDOW MILL ROAD, TURN LEFT INTO R102 PROCEED, TURN LEFT BDWOOD ROAD PASS BP GARAGE PROCEED HLOMENDLINI TOWNSHIP DROP OF AND PICK UP PASSENGERS AND RETURN TO STANGER TAXI RANK ON THE SAME ROUTE.
12.30	FROM STANGER TAXI RANK TURN INTO BALCOMB STREET TURN LEFT INTO CHIEF ALBERT LUTHULI PROCEED PASSING STANGER POLICE STATION TURN RIGHT R102 PROCEED TUR4 RIGHT TETE TOWNSHIP DROP OFF AND PICK UP PASSENGER AND RETURN TO STANGER TAXI RANK ON THE SAME ROUTE.



LGKZNG06-2017-MAY

REGION: ALL

12.31 FROM STANGER TAXI RANK TURN LEFT TO BALCOMB STREET TURN RIGHT TO R102, TURN LEFT BEFORE PASSING GROUTVILLE HIGH SCHOOL THEN INTO D226 AT THEMBENI ONE (MJOSTY STOP) TO DROP OFF AND PICK UP PASSENGERS AND RETURN TO STANGER TAXI RANK ON THE SAME ROUTE.

12.32 FROM STANGER TAXI RANK LEFT INTO BALCOMB STREET TURN LEFT INTO CHIEF ALBERT LUTHULI STREET PROCEED PASSING STANGER POLICE STATION TURN RIGHT TO JOIN R102 TURN LEFT TINLEY MANOR ROAD PASS UNDERNEATH THE BRIDGE PROCEED STRAIGHT TO TINLEY MANOR PICK UP AND DROP OFF AND PICK UP PASSENGERS AND RETURN TO STANGER TAXI RANK ON THE SAME ROUTE.

2)

4)



GAZETTE

LGKZNG06-2017-MAY

REGION: ALL

Application Number: APP0084803

Applicant: JB KANYILE 3) ID NO. 6809055357089

Association: STANGER TAXI OWNERS ASSOCIATION

Existing Licence Holder: NOT APPLICABLE

ID NO. NOT APPLICABLE

Applicant Address:

P O BOX 4555 KWADUKU7A KWAZULU NATAL 4450

Existing Licence Holder Address: 6)

NOT APPLICABLE

Type of application: NEW OPERATING LICENCE

8) **Operating Licence Number: NOTAVAILABLE**

Gazette Number: LGKZNG06-2017-MAY

Vehicle Type: MINIBUS **10)** 1 X 15 (SEATED) + 0 (STANDING)

11) Region: ILEMBE

12.1 STANGER TO DARNAL.

> FROM STANGER TAXI RANK AT THE CORNER OF CATO STREET AND BALCOMB STREET, TURN LEFT INTO BALCOMB STREET, TURN RIGHT INTO GLEDOWMILL ROAD, TURN LEFT INTO R102 TURN LEFT INTO D 159 CROSS RAILWAY BRIDGE (PICK AND DROP PASSENGERS) PROCEED AND TURN RIGHT, CROSS A BRIDGE TOWARDS HULLET SUGARMILL DROP OFF AND PICK UP PASSENGERS AT THE CORNER OF NALLAH AND SAMARDEE ROAD IN DARNAL

122 STANGER TO MANDEN

> IFROM STANGER TAXI RANK AT THE CORNER OF CATO AND BALCOMB STREET, TURN LEFT INTO BALCOMB STREET, TURN RIGHT INTO GLEDOWMILL ROAD, TURN LEFT TO JOIN R102 PROCEED PASSING NEWGEUDELAND, DARNAL, ZINKWAZI, FORT PEARSON TUGELA, TURN LEFT TO JOIN D 258 PROCEED AND TURN RIGHT INTO P459 PROCEED AND TURN LEFT AT THE SET OF ROBOTS, PROCEED AND TURN LEFT INTO MANDENI TAXI RANK, DROP OFF PASSENGERS AND PICK UP PASSENGERS TO STANGER TAXI RANK USING THE SAME ROUTE.

12.3 STANGER TO PIETERMARITZBURG.

> FROM STANGER TAXI RANK RIGHT AT THE CORNER OF CATO AND BALCOMB STREET, TURN RIGHT INTO BALCOMB STREET, TURN LEFT INTO CATO STREET, TURN RIGHT INTO MAHTMA GHANDI STREET WHICH BECOMES ALBERT LUTHULI STREET, JOIN R74, PASS MAPHUMULO, PASS KRANSKOP AND PROCEED WITH R74 PROCEED AND TURN LEFT INTO R33 PROCEED PASSING SEVEN OAK, PASS NEW HANOVER PROCEED WITH R33 AND TURN LEFT TO BHAMBATHA ROAD WHICH BECOMES DR CHOTA MOTALA ROAD BECOMING CHURCH STREET TURN LEFT TO PIETERMARITZBURG TAXI RANK (DROP OFF AND PICK UP PASSENGERS TO STANGER TAXI RANK USING THE SAME ROUTE)

STANGER TO MANGUZI FROM STANGER TAXI RANK AT THE CORNER OF CATO STREET AND BALCOMB 12.4 STREET, TURN LEFT INTO BALCOMB STREET, TURN RIGHT INTO GLEDOWMILL ROAD, TURN LEFT INTO R102 PASSING MANDINI ,GINGINDLOVU AND TURN LEFT INTO R66, TURN RIGHT INTO R102 TO MTHUNZINI, PASS MTUNZINI , PASS EMPANGENI USING R102 JOIN N2 TO MTUBATUBA PASS HLUHLUWE, PASS MKHUZE, TURN RIGHT INTO P522/1 PASS JOZINI PROCEED AND TURN RIGHT INTO P55/2 PROCEED TO OPHONDWENI AND DROP OFF PASSENGERS PROCEED AND JOIN R22, PROCEED UNTIL MANGUZI THEN TURN RIGHT INTO MANGUZI TAXI RANK(DROP OFF AND PICK UP PASSENGERS AND BACK TO STANGER TAXI RANK)



LGKZNG06-2017-MAY

REGION: ALL

- STANGER TO BALLITO BAY FROM STANGER TAXI RANK AT THE CORNER OF CATO AND BALCOMB STREET, TURN LEFT INTO BALCOMB STREET, TURN RIGHT INTO GLEDOWMILL ROAD, TURN RIGHT INTO R102 PASS NTSHAWINI, MELLVILLE, GROUTVILLE START PICKING UP AND DROPPING OFF AT ETETE PROCEED TO SHAKASKRAAL RAILWAY STATION (PICK AND DROP) PROCEED AND TURN LEFT INTO SALT ROCK ROAD CROSS N2 FREEWAY PROCEED PASS SIZANI SCHOOL, PASS SHELL GARAGE, PASS SALT ROCK HOTEL ,JOIN DOLPHIN CRESCENT ROAD ,JOIN OCEAN DRIVE, JOIN DOLPHIN CRESCENT PROCEED AND TURN RIGHT INTO COMPENSATION BEACH BOULEVARD ROAD PROCEED AND TURN INTO TAXI STOP NEXT TO SPAR (DROP OFF AND PICK UP PASSENGERS), RETURN USING COMPENSATION BEACH ROAD , TURN LEFT TO JOIN HAWKINS ROAD, LEFT INTO BALLITO DRIVE PASS CALTEX GARAGE PROCEED TO A TRAFFIC CIRCLE AND TURN LEFT INTO BALLITO BUSINESS PARK (DROP OFF AND PICK UP PASSENGERS) RETURN TO STANGER TAXI RANK USING BALLITO DRIVE TURN LEFT TO JOIN N2 PROCEED TURN LEFT TO JOIN SALT ROCK ROAD, TURN RIGHT TO JOIN R102 PASS UMHLALI POLICE STATION, PASS STANGER POLICE STATION JOIN ALBERT LUTHULI STREET , TURN RIGHT INTO BALCOMB STREET AND TURN LEFT INTO STANGER TAXI RANK (DROP OFF AND PICK UP PASSENGERS).
- 12.6 FROM STANGER TAXI RANK TURN LEFT INTO BELCOMB STREET TURN LEFT TO GLEDOW MILL TURN RIGHT INTO KING SHAKA STREET TURN LEFT INTO R74 PASS STANGER KEARSENEY, DROP OFF PASSENGERS PASS KWANYONGO SPAZA SHOP AT MADUNDUBE AND DROP OF PASSENGERS TURN LEFT TO GLENDALE ROAD PASSING NYASENI STORE TO EMKHAMBINI STOP AT MADUNDUBE, DROP OFF AND PICK UP AT RETURN TO STANGER TAXI RANK ON THE SAME ROUTE.
- 12.7 .STANGER TO BALLITO BAY.

FROM STANGER TAXI RANK AT THE CORNER OF CATO AND BALCOMB STREET, TURN LEFT INTO BALCOMB STREET, TURN RIGHT INTO GLEDOWMILL ROAD, TURN RIGHT INTO R102 PASS NTSHAWINI, MELLVILLE, GROUTVILLE START PICKING UP AND DROPPING OFF AT ETETE PROCEED TO SHAKASKRAAL RAILWAY STATION (PICK AND DROP) PROCEED AND TURN LEFT INTO SALT ROCK ROAD CROSS N2 FREEWAY PROCEED PASS SIZANI SCHOOL, PASS SHELL GARAGE, PASS SALT ROCK HOTEL ,JOIN DOLPHIN CRESCENT ROAD ,JOIN OCEAN DRIVE, JOIN DOLPHIN CRESCENT PROCEED AND TURN RIGHT INTO COMPENSATION BEACH BOULEVARD ROAD PROCEED AND TURN INTO TAXI STOP NEXT TO SPAR (DROP OFF AND PICK UP PASSENGERS), RETURN USING COMPENSATION BEACH ROAD , TURN LEFT TO JOIN HAWKINS ROAD, LEFT INTO BALLITO DRIVE PASS CALTEX GARAGE PROCEED TO A TRAFFIC CIRCLE AND TURN LEFT INTO BALLITO BUSINESS PARK (DROP OFF AND PICK UP PASSENGERS) RETURN TO STANGER TAXI RANK USING BALLITO DRIVE TURN LEFT TO JOIN N2 PROCEED TURN LEFT TO JOIN SALT ROCK ROAD, TURN RIGHT TO JOIN R102 PASS UMHLALI POLICE STATION, PASS STANGER POLICE STATION JOIN ALBERT LUTHULI STREET , TURN RIGHT INTO BALCOMB STREET AND TURN LEFT INTO STANGER TAXI RANK (DROP OFF AND PICK UP PASSENGERS).

- 12.8 FROM STANGER TAXI RANK TURN LEFT INTO BALCOMB STREET, RIGHT INTO GLEDOW MILL ROAD TURN LEFT INTO R102 TURN RIGHT INTO R74 PROCEED TO BLYTHEDALE BEACH TO DROP OFF AND PICK UP PASSENGERS AND RETURN TO STANGER TAXI RANK ON THE SAMEROUTE.
- 12.9 FROM STANGER TAXI RANK, TURN RIGHT INTO GLEDOW MILL ROAD, TURN RIGHT INTO R102
 PROCEED ALONG R102,, TURN LEFT AND PASS GROUTVILLE CLINIC PASS ALDENVILLE PRIMARY
 SCHOOL PASS THE CHARLOTEDALE RAILWAY STATION, TURN LEFT TO CHARLOTEDALE INFORMAL
 SETTELMENT, PICK UP AND DROP PASSENGERS AND RETURN TO STANGER TAXI RANK ON THE SAME
 ROUTE.
- 12.10 FROM STANGER TAXI RANK RIGHT TO BALCOMB STREET LEFT TO CHIEF ALBERT STREET PROCEED PASSING STANGER POLICE STATION, TURN RIGHT TO R102 PASSING CRANBROOK ROAD PROCEED ALONG CRANBOOK ROAD AND PASS ZILUNGISELE PRIOMARY SCHOOL AND MGIGIMBE PRIMARY SCHOOL BOTH ON THE LEFT AND AT CRANBROOK PICK AND DROP PASSENGERS AND RETURN TO STANGER TAXI RANK ON THE SAME ROUTE.
- 12.11 FROM STANGER TAXI RANK RIGHT INTO BALCOMB STREET LEFT INTO GLEDOMILL ROAD, TURN RIGHT INTO KING SHAKA ROAD PROCEED ALONG DOESBURGH ROAD, TURN LEFT TO P10 PASS SHAKAMBULA PASS EMPUMELELO CLINIC LEFT INTO DORINGKOP DROP AND PICK UP PASSENGERS AND RETURN ON TO STANGER TAXI RANK ON THE SAME ROUTE.
- 12.12 FROM STANGER TAXI RANK, RIGHT BALCOMBE STREET, TURN LEFT TO CHIEF ALBERT LUTHULI STREET PROCEED PASSING STANGER POLICE STATION, TURN RIGHT TO R102 PROCEED ALONG R102, TURN RIGHT ON COMPENSATION ROAD PROCEED TO DRIEFONTEIN TAXI RANK DROP AND PICK UP PASSENGERS AND RETURN TO STANGER TAXI RANK ON THE SAME ROUTE.



LGKZNG06-2017-MAY

12.13	FROM STANGER TAXI RANK TURN LEFT TO BALCOMB STREET TURN RIGHT TO GLEDOW MILL TURN LEFT TO R102 NORTH, PROCEED STRAIGHT UNTIL TURN LEFT TO R34 TURN RIGHT TO UNNAMED ROAD AFTER MAXWELL TURN RIGHT TO COMMERCIAL ROAD AND TURN RIGHT INTO EMPANGENI B RANK. DROP OF AND PICK UP PASSENGERS AND RETURN TO STANGER TAXI RANK ON THE SAME ROUTE.
12.14	FROM STANGER TAXI RANK TURN LEFT TO BALCOMB TURN, RIGHT TO GLEDOW MILL ROAD, LEFT TO R102 TURN RIGHT TO JOIN R74 PROCEED STRAIGHT UNTIL YOU JOIN N2 SOUTH FREEWAY PROCEED AND TURN TO THE FIRST LEFT TURN OFF, TURN RIGHT TO D226 AND CROSS OVER N2 FREEWAY, TURN TO THE FIRST RIGHT PALM LAND PASSING B&B TO ETHEMBENI TWO DROP OFF AND PICK UP PASSENGERS AND RETURN TO STANGER TAXI RANK ON THE SAME ROUTE
12.15	FROM STANGER TAXI RANK TURN LEFT TO BALCOMB STREET TURN RIGHT INTO GLEDOW MILL ROAD CROSS R102 THEN PROCEED ALONG GLEDOW MILL ROAD PASSING GLEDOW SUGAR MILL DROP OFF PASSENGERS TO GLEDOW MINI MARKET AND DROP OFF AND PICK UP PASSENGERS PROCEED TO GLEDOW MILL MINI MARKET AND DROP OFF AND PICK UP PASSENGERS AND RETURN TO STANGER TAXI RANK IN THE SAME ROUTE.
12.16	FROM STANGER TAXI RANK TURN LEFT INTO BELCOMB STREET TURN LEFT INTO GLEDOW MILL ROUTE, RIGHT INTO KING SHAKA STREET LEFT INTO R74, PROCEED AND TURN LEFT INTO DURBAN STREET INTO GREYTOWN TAXI RANK DROP OFF AND PICK UP PASSENGERS RETURN TO STANGER TAXI RANK ON THE SAME ROUTE.
12.17	FROM STANGER TAXI RANK TURN INTO BALCOMB STREET TURN LEFT INTO CHIEF ALBERT STREET PASSING STANGER POLICE STATIONTURN RIGHT TO JOIN R102 PASSING NONHLEVU HIGH SCHOOL AT GROUTVILLE DROP OFF AND PICK UP PASSENGER AND TURN RIGHT TO D393 AT GROUTVILLE DROP OFF AND PICK UP PASSENGERS AND RETURN TO STANGER TAXI RANK ON THE SAME ROUTE.
12.18	FROM STANGER TAXI RANK TURN RIGHT TO BALCOMB STREET AND LEFT TO ALBERT LUTHULI STREET JOIN R102 PROCEED AND TURN RIGHT TO NOKUKHANYA LUTHULI STREET PASS LUTHULI MUSEUM, TURN LEFT AT THE T JUNCTION PASS THE GRAVE YARD AT MELANDA TO DROP OF AND PICK UP PASSENGERS AND RETURN TO STANGER TAXI RANK ON THE SAME ROUTE.
12.19	FROM STANGER TAXI RANK RIGHT INTO BALCOMB STREET LEFT INTO GLEDMILL ROAD, TURN RIGHT INTO KING SHAKA PROCEED INTO DOESBURG ROAD, LEFT INTO LINDELANI ROAD DROP OFF AND PICK UP PASSENGERS AND RETURN TO STANGER TAXI RANK ON THE SAME ROUTE.
12.20	FROM STANGER TAXI RANK LEFT ONTO BALCOMB STREET TURN RIGHT INTO GLEDOW MILL ROAD LEFT INTO R102 RIGHT INTO R74 PROCEED TO JOIN N2 NORTH FREEWAY PASS MTHUNZINI TOLL PLAZA, PROCEED UNTIL TURN RIGHT TO JOIN TO JOIN R618 TURN LEFT TO INYATHI ROAD AND TURN RIGHT INTO MTUBATUBA TAXI RANK, DROP OFF AND PICK UP RETURN TO STANGER TAXI RANK ON THE SAME ROUTE.
12.21	FROM STANGER TAXI RANK LEFT BALCOMB STREET, TURN RIGHT TO GLEDOW MILL ROAD TURN RIGHT TO R102 TURN RIGHT INTO NEW GEELERLAND AND DROP OFF AND PICK UP PASSENGERS AND RETURN TO STANGER TYAXI RANK ON THE SAME ROUTE.
12.22	FROM STANGER TAXI RANK TURN INTO BALCOMB STREET TURN LEFT INTO CHIEF ALBERT STREET PASSING STANGER POLICE STATION TURN INTO R102 TURN RIGHT INTO CEMETERY ROAD PROCEED TO NKOBONGO TOWNSHIP DROP OFF AND PICK UP PASSENGER AND RETURN TO STQANGER TAXI RANK ON THE SAME route.
12.23	FROM STANGER TAXI RANK TURN RIGHT TO BALCOMB STREET TURN LEFT INTO CHIEF ALBERT STREET PROCEED STANGER PASSING POLICE STATION JOIN R102 TURN RIGHT AT GLEDOW CROSSING AND TURN RIGHT INTO NTSHAWINI AREA THEN LEFT AT MAGANGA COTTAGE TO DROP AND PICK PASSENGERS AND RETURN TO STANGER TAXI RANK ON THE SAME.
12.24	FROM STANGER TAXI RANK TURN INTO BALCOMB STREET TURN RIGHT GELDOW MILL ROAD, TURN LEFT INTO R102, TURN LEFT TO DARNALL ROAD, TURN LEFT AND PROCEED NYATHIKAZI PROCEED TO NYATHIKAZI DROP OFF AND PICK UP PASSENGER AND RETURN TO STANGER TAXI RANK ON THE SAME ROUTE
12.25	FROM STANGER TAXI RANK LEFT TO BALCOMB STREET TURN LEFT TO GLEDOW MILL ROAD, TURN RIGHT TO KING SHAKA ROAD PROCEED ALONG DOESBURG ROAD TURN LEFT TO SANSOSI PICK UP AND DROP OFF PASSENGERS AND RETURN TO STANGER TAXI RANK ON THE SAME ROUTE.
12.26	FROM STANGER TAXI RANK TURN INTO BALCOMB STREET TURN LEFT INTO CHIEF ALBERT STREET PASSING STANGER POLICE STATION TURN INTO R102 INTO SHAKASKRAAL CBD TURN RIGHT INTO SCHOOL ROAD PROCEED TO NKOBONGO TOWNSHIP DROP OFF AND PICK UP PASSENGER AND RETURN TO STANGER TAXI RANK ON THE SAME ROUTE.



LGKZNG06-2017-MAY

	KE OF OTHER PARTY.
12.27	FROM STANGER TAXI RANK TURN LEFT TO BALCOMB STREET TURN LEFT INTO GLEDOW MILL RAOD TURN RIGHT INTO KING SHAKA, TURN LEFT INTO MAHATMA GANDI ROAD TURN RIGHT INTO CATO STREET ALONG SHAKAVILLE, DROP OFF PASSENGER AND PICK UP TURN LEFT TO BAUHINIA RIGHT INTO SHAKAVILLE STREET LEFT TO SCHOOL STREET LEFT TO MDIMA RIGHT TO MAFAVUKE, RIGHT TO NOBAMBA RIGHT TO MFECANE AND DROP OFF AND PICK UP PASSENGERS AND RETURN TO STANGER TAXI RANK ON THE SAME ROUTE.
12.28	FROM STANGER TAXI RANK TURN LEFT TO BALCOMB STREET TURN RIGHT TO GLEDOW MILL ROAD PROCEED AND TURN RIGHT TO JOIN R102 ALONG R102 TURN LEFT SALT ROCK ROAD AND CROSSOVER N2 FREEWAY INTO SHEFIELD BEACH ROAD PROCEED SHEFIELD BEACH ROAD DROP OFF PASSENGERS PASSING CBD TO BP GARAGE TO SHEFIELD BEACH DROP OFF AND PICK UP PASSENGERS AND RETURN TO STANGER TAXI RANK ON THE SAME ROUTE.
12.29	FROM STANGER TAXI RANK TURN INTO BALCOMB STREET TURN LEFT INTO CHIEF ALBERT STREET PASSING STANGER POLICE STATION TURN INTO R102 TURN RIGHT TO ZIHLABATHINI PASSING LLOYD SCHOOL TURN LEFT PROCEED TO SHOMBELA TOWNSHIP DROP OFF AND PICK UP PASSENGER AND RETURN TO STANGER TAXI RANK ON THE SAME ROUTE.
12.30	FROM STANGER TAXI RANK TURN LEFT INTO BALCOMB STREET TURN RIGHT INTO GLEDOW MILL ROAD, TURN LEFT INTO R102 PROCEED, TURN LEFT BDWOOD ROAD PASS BP GARAGE PROCEED HLOMENDLINI TOWNSHIP DROP OF AND PICK UP PASSENGERS AND RETURN TO STANGER TAXI RANK ON THE SAME ROUTE.
12.31	FROM STANGER TAXI RANK TURN INTO BALCOMB STREET TURN LEFT INTO CHIEF ALBERT LUTHULI PROCEED PASSING STANGER POLICE STATION TURN RIGHT R102 PROCEED TUR4 RIGHT TETE TOWNSHIP DROP OFF AND PICK UP PASSENGER AND RETURN TO STANGER TAXI RANK ON THE SAME ROUTE.
12.32	FROM STANGER TAXI RANK TURN LEFT TO BALCOMB STREET TURN RIGHT TO R102, TURN LEFT BEFORE PASSING GROUTVILLE HIGH SCHOOL THEN INTO D226 AT THEMBENI ONE (MJOSTY STOP) TO DROP OFF AND PICK UP PASSENGERS AND RETURN TO STANGER TAXI RANK ON THE SAME ROUTE.
12.33	FROM STANGER TAXI RANK LEFT INTO BALCOMB STREET TURN LEFT INTO CHIEF ALBERT LUTHULI STREET PROCEED PASSING STANGER POLICE STATION TURN RIGHT TO JOIN R102 TURN LEFT TINLEY MANOR ROAD PASS UNDERNEATH THE BRIDGE PROCEED STRAIGHT TO TINLEY MANOR PICK UP AND DROP OFF AND PICK UP PASSENGERS AND RETURN TO STANGER TAXI RANK ON THE SAME ROUTE.

2)

4)

8)

3)



GAZETTE

LGKZNG06-2017-MAY

REGION: ALL

Gazette Number: LGKZNG06-2017-MAY

Operating Licence Number: NOTAVAILABLE

1) Application Number: APP0084809

Applicant: JB KANYILE ID NO. 6809055357089

Association: STANGER TAXI OWNERS ASSOCIATION

5) Existing Licence Holder: NOT APPLICABLE

ID NO. NOT APPLICABLE

4450Existing Licence Holder Address:

NOT APPLICABLE

Applicant Address:

P O BOX 4555

KWADUKUZA KWAZULU NATAL

7) Type of application: NEW OPERATING LICENCE

10) 1 X 12 (SEATED) + 0 (STANDING)

9) Vehicle Type: MINIBUS

11) Region: ILEMBE

12.1 STANGER TO DARNAL.

FROM STANGER TAXI RANK AT THE CORNER OF CATO STREET AND BALCOMB STREET, TURN LEFT INTO BALCOMB STREET, TURN RIGHT INTO GLEDOWMILL ROAD, TURN LEFT INTO R102 TURN LEFT INTO D 159 CROSS RAILWAY BRIDGE (PICK AND DROP PASSENGERS) PROCEED AND TURN RIGHT, CROSS A BRIDGE TOWARDS HULLET SUGARMILL DROP OFF AND PICK UP PASSENGERS AT THE CORNER OF NALLAH AND SAMARDEE ROAD IN DARNAL.

12.2 STANGER TO MANDEN.

IFROM STANGER TAXI RANK AT THE CORNER OF CATO AND BALCOMB STREET, TURN LEFT INTO BALCOMB STREET, TURN RIGHT INTO GLEDOWMILL ROAD, TURN LEFT TO JOIN R102 PROCEED PASSING NEWGEUDELAND, DARNAL, ZINKWAZI, FORT PEARSON TUGELA, TURN LEFT TO JOIN D 258 PROCEED AND TURN RIGHT INTO P459 PROCEED AND TURN LEFT AT THE SET OF ROBOTS, PROCEED AND TURN LEFT INTO MANDENI TAXI RANK, DROP OFF PASSENGERS AND PICK UP PASSENGERS TO STANGER TAXI RANK USING THE SAME ROUTE.

12.3 .STANGER TO PIETERMARITZBURG.

FROM STANGER TAXI RANK RIGHT AT THE CORNER OF CATO AND BALCOMB STREET, TURN RIGHT INTO BALCOMB STREET, TURN LEFT INTO CATO STREET, TURN RIGHT INTO MAHTMA GHANDI STREET WHICH BECOMES ALBERT LUTHULI STREET, JOIN R74, PASS MAPHUMULO, PASS KRANSKOP AND PROCEED WITH R74 PROCEED AND TURN LEFT INTO R33 PROCEED PASSING SEVEN OAK, PASS NEW HANOVER PROCEED WITH R33 AND TURN LEFT TO BHAMBATHA ROAD WHICH BECOMES DR CHOTA MOTALA ROAD BECOMING CHURCH STREET TURN LEFT TO PIETERMARITZBURG TAXI RANK (DROP OFF AND PICK UP PASSENGERS TO STANGER TAXI RANK USING THE SAME ROUTE).

12.4 STANGER TO MANGUZI FROM STANGER TAXI RANK AT THE CORNER OF CATO STREET AND BALCOMB STREET, TURN LEFT INTO BALCOMB STREET, TURN RIGHT INTO GLEDOWMILL ROAD, TURN LEFT INTO R102 PASSING MANDINI, GINGINDLOVU AND TURN LEFT INTO R66, TURN RIGHT INTO R102 TO MTHUNZINI, PASS MTUNZINI, PASS EMPANGENI USING R102 JOIN N2 TO MTUBATUBA PASS HLUHLUWE, PASS MKHUZE, TURN RIGHT INTO P552/1 PASS JOZINI PROCEED AND TURN RIGHT INTO P55/2 PROCEED TO OPHONDWENI AND DROP OFF PASSENGERS PROCEED AND JOIN R22, PROCEED UNTIL MANGUZI THEN TURN RIGHT INTO MANGUZI TAXI RANK (DROP OFF AND PICK UP PASSENGERS AND BACK TO STANGER TAXI RANK)



LGKZNG06-2017-MAY

REGION: ALL

- 12.5 STANGER TO BALLITO BAY FROM STANGER TAXI RANK AT THE CORNER OF CATO AND BALCOMB STREET, TURN LEFT INTO BALCOMB STREET, TURN RIGHT INTO GLEDOWMILL ROAD, TURN RIGHT INTO R102 PASS NTSHAWINI, MELLVILLE, GROUTVILLE START PICKING UP AND DROPPING OFF AT ETETE PROCEED TO SHAKASKRAAL RAILWAY STATION (PICK AND DROP) PROCEED AND TURN LEFT INTO SALT ROCK ROAD CROSS N2 FREEWAY PROCEED PASS SIZANI SCHOOL, PASS SHELL GARAGE, PASS SALT ROCK HOTEL ,JOIN DOLPHIN CRESCENT ROAD ,JOIN OCEAN DRIVE, JOIN DOLPHIN CRESCENT PROCEED AND TURN RIGHT INTO COMPENSATION BEACH BOULEVARD ROAD PROCEED AND TURN INTO TAXI STOP NEXT TO SPAR (DROP OFF AND PICK UP PASSENGERS), RETURN USING COMPENSATION BEACH ROAD , TURN LEFT TO JOIN HAWKINS ROAD, LEFT INTO BALLITO DRIVE PASS CALTEX GARAGE PROCEED TO A TRAFFIC CIRCLE AND TURN LEFT INTO BALLITO BUSINESS PARK (DROP OFF AND PICK UP PASSENGERS) RETURN TO STANGER TAXI RANK USING BALLITO DRIVE TURN LEFT TO JOIN N2 PROCEED TURN LEFT TO JOIN SALT ROCK ROAD, TURN RIGHT TO JOIN R102 PASS UMHLALI POLICE STATION, PASS STANGER POLICE STATION JOIN ALBERT LUTHULI STREET, TURN RIGHT INTO BALCOMB STREET AND TURN LEFT INTO STANGER TAXI RANK (DROP OFF AND PICK UP PASSENGERS).
- 12.6 FROM STANGER TAXI RANK TURN LEFT INTO BELCOMB STREET TURN LEFT TO GLEDOW MILL TURN RIGHT INTO KING SHAKA STREET TURN LEFT INTO R74 PASS STANGER KEARSENEY, DROP OFF PASSENGERS PASS KWANYONGO SPAZA SHOP AT MADUNDUBE AND DROP OF PASSENGERS TURN LEFT TO GLENDALE ROAD PASSING NYASENI STORE TO EMKHAMBINI STOP AT MADUNDUBE, DROP OFF AND PICK UP AT RETURN TO STANGER TAXI RANK ON THE SAME ROUTE.
- 12.7 .STANGER TO BALLITO BAY.

FROM STANGER TAXI RANK AT THE CORNER OF CATO AND BALCOMB STREET, TURN LEFT INTO BALCOMB STREET, TURN RIGHT INTO GLEDOWMILL ROAD, TURN RIGHT INTO R102 PASS NTSHAWINI, MELLVILLE, GROUTVILLE START PICKING UP AND DROPPING OFF AT ETETE PROCEED TO SHAKASKRAAL RAILWAY STATION (PICK AND DROP) PROCEED AND TURN LEFT INTO SALT ROCK ROAD CROSS N2 FREEWAY PROCEED PASS SIZANI SCHOOL, PASS SHELL GARAGE, PASS SALT ROCK HOTEL ,JOIN DOLPHIN CRESCENT ROAD ,JOIN OCEAN DRIVE, JOIN DOLPHIN CRESCENT PROCEED AND TURN RIGHT INTO COMPENSATION BEACH BOULEVARD ROAD PROCEED AND TURN INTO TAXI STOP NEXT TO SPAR (DROP OFF AND PICK UP PASSENGERS), RETURN USING COMPENSATION BEACH ROAD , TURN LEFT TO JOIN HAWKINS ROAD, LEFT INTO BALLITO DRIVE PASS CALTEX GARAGE PROCEED TO A TRAFFIC CIRCLE AND TURN LEFT INTO BALLITO BUSINESS PARK (DROP OFF AND PICK UP PASSENGERS) RETURN TO STANGER TAXI RANK USING BALLITO DRIVE TURN LEFT TO JOIN N2 PROCEED TURN LEFT TO JOIN SALT ROCK ROAD, TURN RIGHT TO JOIN R102 PASS UMHLALI POLICE STATION, PASS STANGER POLICE STATION JOIN ALBERT LUTHULI STREET , TURN RIGHT INTO BALCOMB STREET AND TURN LEFT INTO STANGER TAXI RANK (DROP OFF AND PICK UP PASSENGERS).

- 12.8 FROM STANGER TAXI RANK TURN LEFT INTO BALCOMB STREET, RIGHT INTO GLEDOW MILL ROAD TURN LEFT INTO R102 TURN RIGHT INTO R74 PROCEED TO BLYTHEDALE BEACH TO DROP OFF AND PICK UP PASSENGERS AND RETURN TO STANGER TAXI RANK ON THE SAMEROUTE.
- 12.9 FROM STANGER TAXI RANK, TURN RIGHT INTO GLEDOW MILL ROAD, TURN RIGHT INTO R102
 PROCEED ALONG R102,, TURN LEFT AND PASS GROUTVILLE CLINIC PASS ALDENVILLE PRIMARY
 SCHOOL PASS THE CHARLOTEDALE RAILWAY STATION, TURN LEFT TO CHARLOTEDALE INFORMAL
 SETTELMENT, PICK UP AND DROP PASSENGERS AND RETURN TO STANGER TAXI RANK ON THE SAME
 ROUTE.
- 12.10 FROM STANGER TAXI RANK RIGHT TO BALCOMB STREET LEFT TO CHIEF ALBERT STREET PROCEED PASSING STANGER POLICE STATION, TURN RIGHT TO R102 PASSING CRANBROOK ROAD PROCEED ALONG CRANBOOK ROAD AND PASS ZILUNGISELE PRIOMARY SCHOOL AND MGIGIMBE PRIMARY SCHOOL BOTH ON THE LEFT AND AT CRANBROOK PICK AND DROP PASSENGERS AND RETURN TO STANGER TAXI RANK ON THE SAME ROUTE.
- 12.11 FROM STANGER TAXI RANK RIGHT INTO BALCOMB STREET LEFT INTO GLEDOMILL ROAD, TURN RIGHT INTO KING SHAKA ROAD PROCEED ALONG DOESBURGH ROAD, TURN LEFT TO P10 PASS SHAKAMBULA PASS EMPUMELELO CLINIC LEFT INTO DORINGKOP DROP AND PICK UP PASSENGERS AND RETURN ON TO STANGER TAXI RANK ON THE SAME ROUTE.
- 12.12 FROM STANGER TAXI RANK, RIGHT BALCOMBE STREET, TURN LEFT TO CHIEF ALBERT LUTHULI STREET PROCEED PASSING STANGER POLICE STATION, TURN RIGHT TO R102 PROCEED ALONG R102, TURN RIGHT ON COMPENSATION ROAD PROCEED TO DRIEFONTEIN TAXI RANK DROP AND PICK UP PASSENGERS AND RETURN TO STANGER TAXI RANK ON THE SAME ROUTE.



LGKZNG06-2017-MAY

12.13	FROM STANGER TAXI RANK TURN LEFT TO BALCOMB STREET TURN RIGHT TO GLEDOW MILL TURN LEFT TO R102 NORTH, PROCEED STRAIGHT UNTIL TURN LEFT TO R34 TURN RIGHT TO UNNAMED ROAD AFTER MAXWELL TURN RIGHT TO COMMERCIAL ROAD AND TURN RIGHT INTO EMPANGENI B RANK. DROP OF AND PICK UP PASSENGERS AND RETURN TO STANGER TAXI RANK ON THE SAME ROUTE.
12.14	FROM STANGER TAXI RANK TURN LEFT TO BALCOMB TURN, RIGHT TO GLEDOW MILL ROAD, LEFT TO R102 TURN RIGHT TO JOIN R74 PROCEED STRAIGHT UNTIL YOU JOIN N2 SOUTH FREEWAY PROCEED AND TURN TO THE FIRST LEFT TURN OFF, TURN RIGHT TO D226 AND CROSS OVER N2 FREEWAY, TURN TO THE FIRST RIGHT PALM LAND PASSING B& B TO ETHEMBENI TWO DROP OFF AND PICK UP PASSENGERS AND RETURN TO STANGER TAXI RANK ON THE SAME ROUTE
12.15	FROM STANGER TAXI RANK TURN LEFT TO BALCOMB STREET TURN RIGHT INTO GLEDOW MILL ROAD CROSS R102 THEN PROCEED ALONG GLEDOW MILL ROAD PASSING GLEDOW SUGAR MILL DROP OFF PASSENGERS TO GLEDOW MINI MARKET AND DROP OFF AND PICK UP PASSENGERS PROCEED TO GLEDOW MILL MINI MARKET AND DROP OFF AND PICK UP PASSENGERS AND RETURN TO STANGER TAXI RANK IN THE SAME ROUTE.
12.16	FROM STANGER TAXI RANK TURN LEFT INTO BELCOMB STREET TURN LEFT INTO GLEDOW MILL ROUTE, RIGHT INTO KING SHAKA STREET LEFT INTO R74, PROCEED AND TURN LEFT INTO DURBAN STREET INTO GREYTOWN TAXI RANK DROP OFF AND PICK UP PASSENGERS RETURN TO STANGER TAXI RANK ON THE SAME ROUTE.
12.17	FROM STANGER TAXI RANK TURN INTO BALCOMB STREET TURN LEFT INTO CHIEF ALBERT STREET PASSING STANGER POLICE STATIONTURN RIGHT TO JOIN R102 PASSING NONHLEVU HIGH SCHOOL AT GROUTVILLE DROP OFF AND PICK UP PASSENGER AND TURN RIGHT TO D393 AT GROUTVILLE DROP OFF AND PICK UP PASSENGERS AND RETURN TO STANGER TAXI RANK ON THE SAME ROUTE.
12.18	FROM STANGER TAXI RANK TURN RIGHT TO BALCOMB STREET AND LEFT TO ALBERT LUTHULI STREET JOIN R102 PROCEED AND TURN RIGHT TO NOKUKHANYA LUTHULI STREET PASS LUTHULI MUSEUM, TURN LEFT AT THE T JUNCTION PASS THE GRAVE YARD AT MELANDA TO DROP OF AND PICK UP PASSENGERS AND RETURN TO STANGER TAXI RANK ON THE SAME ROUTE.
12.19	FROM STANGER TAXI RANK RIGHT INTO BALCOMB STREET LEFT INTO GLEDMILL ROAD, TURN RIGHT INTO KING SHAKA PROCEED INTO DOESBURG ROAD, LEFT INTO LINDELANI ROAD DROP OFF AND PICK UP PASSENGERS AND RETURN TO STANGER TAXI RANK ON THE SAME ROUTE.
12.20	FROM STANGER TAXI RANK LEFT ONTO BALCOMB STREET TURN RIGHT INTO GLEDOW MILL ROAD LEFT INTO R102 RIGHT INTO R74 PROCEED TO JOIN N2 NORTH FREEWAY PASS MTHUNZINI TOLL PLAZA, PROCEED UNTIL TURN RIGHT TO JOIN TO JOIN R618 TURN LEFT TO INYATHI ROAD AND TURN RIGHT INTO MTUBATUBA TAXI RANK, DROP OFF AND PICK UP RETURN TO STANGER TAXI RANK ON THE SAME ROUTE.
12.21	FROM STANGER TAXI RANK LEFT BALCOMB STREET, TURN RIGHT TO GLEDOW MILL ROAD TURN RIGHT TO R102 TURN RIGHT INTO NEW GEELERLAND AND DROP OFF AND PICK UP PASSENGERS AND RETURN TO STANGER TYAXI RANK ON THE SAME ROUTE.
12.22	FROM STANGER TAXI RANK TURN INTO BALCOMB STREET TURN LEFT INTO CHIEF ALBERT STREET PASSING STANGER POLICE STATION TURN INTO R102 TURN RIGHT INTO CEMETERY ROAD PROCEED TO NKOBONGO TOWNSHIP DROP OFF AND PICK UP PASSENGER AND RETURN TO STQANGER TAXI RANK ON THE SAME route.
12.23	FROM STANGER TAXI RANK TURN RIGHT TO BALCOMB STREET TURN LEFT INTO CHIEF ALBERT STREET PROCEED STANGER PASSING POLICE STATION JOIN R102 TURN RIGHT AT GLEDOW CROSSING AND TURN RIGHT INTO NTSHAWINI AREA THEN LEFT AT MAGANGA COTTAGE TO DROP AND PICK PASSENGERS AND RETURN TO STANGER TAXI RANK ON THE SAME.
12.24	FROM STANGER TAXI RANK TURN INTO BALCOMB STREET TURN RIGHT GELDOW MILL ROAD, TURN LEFT INTO R102, TURN LEFT TO DARNALL ROAD, TURN LEFT AND PROCEED NYATHIKAZI PROCEED TO NYATHIKAZI DROP OFF AND PICK UP PASSENGER AND RETURN TO STANGER TAXI RANK ON THE SAME ROUTE
12.25	FROM STANGER TAXI RANK LEFT TO BALCOMB STREET TURN LEFT TO GLEDOW MILL ROAD, TURN RIGHT TO KING SHAKA ROAD PROCEED ALONG DOESBURG ROAD TURN LEFT TO SANSOSI PICK UP AND DROP OFF PASSENGERS AND RETURN TO STANGER TAXI RANK ON THE SAME ROUTE.
12.26	FROM STANGER TAXI RANK TURN INTO BALCOMB STREET TURN LEFT INTO CHIEF ALBERT STREET PASSING STANGER POLICE STATION TURN INTO R102 INTO SHAKASKRAAL CBD TURN RIGHT INTO SCHOOL ROAD PROCEED TO NKOBONGO TOWNSHIP DROP OFF AND PICK UP PASSENGER AND RETURN TO STANGER TAXI RANK ON THE SAME ROUTE.



LGKZNG06-2017-MAY

REGION. ALL
FROM STANGER TAXI RANK TURN LEFT TO BALCOMB STREET TURN LEFT INTO GLEDOW MILL RAOD TURN RIGHT INTO KING SHAKA, TURN LEFT INTO MAHATMA GANDI ROAD TURN RIGHT INTO CATO STREET ALONG SHAKAVILLE, DROP OFF PASSENGER AND PICK UP TURN LEFT TO BAUHINIA RIGHT INTO SHAKAVILLE STREET LEFT TO SCHOOL STREET LEFT TO MDIMA RIGHT TO MAFAVUKE, RIGHT TO NOBAMBA RIGHT TO MFECANE AND DROP OFF AND PICK UP PASSENGERS AND RETURN TO STANGER TAXI RANK ON THE SAME ROUTE.
FROM STANGER TAXI RANK TURN LEFT TO BALCOMB STREET TURN RIGHT TO GLEDOW MILL ROAD PROCEED AND TURN RIGHT TO JOIN R102 ALONG R102 TURN LEFT SALT ROCK ROAD AND CROSSOVER N2 FREEWAY INTO SHEFIELD BEACH ROAD PROCEED SHEFIELD BEACH ROAD DROP OFF PASSENGERS PASSING CBD TO BP GARAGE TO SHEFIELD BEACH DROP OFF AND PICK UP PASSENGERS AND RETURN TO STANGER TAXI RANK ON THE SAME ROUTE.
FROM STANGER TAXI RANK TURN INTO BALCOMB STREET TURN LEFT INTO CHIEF ALBERT STREET PASSING STANGER POLICE STATION TURN INTO R102 TURN RIGHT TO ZIHLABATHINI PASSING LLOYD SCHOOL TURN LEFT PROCEED TO SHOMBELA TOWNSHIP DROP OFF AND PICK UP PASSENGER AND RETURN TO STANGER TAXI RANK ON THE SAME ROUTE.
FROM STANGER TAXI RANK TURN LEFT INTO BALCOMB STREET TURN RIGHT INTO GLEDOW MILL ROAD, TURN LEFT INTO R102 PROCEED, TURN LEFT BDWOOD ROAD PASS BP GARAGE PROCEED HLOMENDLINI TOWNSHIP DROP OF AND PICK UP PASSENGERS AND RETURN TO STANGER TAXI RANK ON THE SAME ROUTE.
FROM STANGER TAXI RANK TURN INTO BALCOMB STREET TURN LEFT INTO CHIEF ALBERT LUTHULI PROCEED PASSING STANGER POLICE STATION TURN RIGHT R102 PROCEED TUR4 RIGHT TETE TOWNSHIP DROP OFF AND PICK UP PASSENGER AND RETURN TO STANGER TAXI RANK ON THE SAME ROUTE.
FROM STANGER TAXI RANK TURN LEFT TO BALCOMB STREET TURN RIGHT TO R102, TURN LEFT BEFORE PASSING GROUTVILLE HIGH SCHOOL THEN INTO D226 AT THEMBENI ONE (MJOSTY STOP) TO DROP OFF AND PICK UP PASSENGERS AND RETURN TO STANGER TAXI RANK ON THE SAME ROUTE.
FROM STANGER TAXI RANK LEFT INTO BALCOMB STREET TURN LEFT INTO CHIEF ALBERT LUTHULI STREET PROCEED PASSING STANGER POLICE STATION TURN RIGHT TO JOIN R102 TURN LEFT TINLEY MANOR ROAD PASS UNDERNEATH THE BRIDGE PROCEED STRAIGHT TO TINLEY MANOR PICK UP AND DROP OFF AND PICK UP PASSENGERS AND RETURN TO STANGER TAXI RANK ON THE SAME ROUTE.

2)

4)

8)



GAZETTE

LGKZNG06-2017-MAY

REGION: ALL

1) Application Number: APP0084811

 Applicant: JB KANYILE ID NO. 6809055357089

Association: STANGER TAXI OWNERS ASSOCIATION

5) Existing Licence Holder: NOT APPLICABLE

ID NO. NOT APPLICABLE

4450Existing Licence Holder Address:

Gazette Number: LGKZNG06-2017-MAY

Operating Licence Number: NOTAVAILABLE

NOT APPLICABLE

Applicant Address:

P O BOX 4555

KWADUKUZA KWAZULU NATAL

7) Type of application: NEW OPERATING LICENCE

• •

10) 1 X 15 (SEATED) + 0 (STANDING)

11) Region: ILEMBE

12.1 STANGER TO DARNAL.

Vehicle Type: MINIBUS

FROM STANGER TAXI RANK AT THE CORNER OF CATO STREET AND BALCOMB STREET, TURN LEFT INTO BALCOMB STREET, TURN RIGHT INTO GLEDOWMILL ROAD, TURN LEFT INTO R102 TURN LEFT INTO D 159 CROSS RAILWAY BRIDGE (PICK AND DROP PASSENGERS) PROCEED AND TURN RIGHT, CROSS A BRIDGE TOWARDS HULLET SUGARMILL DROP OFF AND PICK UP PASSENGERS AT THE CORNER OF NALLAH AND SAMARDEE ROAD IN DARNAL.

12.2 STANGER TO MANDEN.

IFROM STANGER TAXI RANK AT THE CORNER OF CATO AND BALCOMB STREET, TURN LEFT INTO BALCOMB STREET, TURN RIGHT INTO GLEDOWMILL ROAD, TURN LEFT TO JOIN R102 PROCEED PASSING NEWGEUDELAND, DARNAL, ZINKWAZI, FORT PEARSON TUGELA, TURN LEFT TO JOIN D 258 PROCEED AND TURN RIGHT INTO P459 PROCEED AND TURN LEFT AT THE SET OF ROBOTS, PROCEED AND TURN LEFT INTO MANDENI TAXI RANK, DROP OFF PASSENGERS AND PICK UP PASSENGERS TO STANGER TAXI RANK USING THE SAME ROUTE.

12.3 .STANGER TO PIETERMARITZBURG.

FROM STANGER TAXI RANK RIGHT AT THE CORNER OF CATO AND BALCOMB STREET, TURN RIGHT INTO BALCOMB STREET, TURN LEFT INTO CATO STREET, TURN RIGHT INTO MAHTMA GHANDI STREET WHICH BECOMES ALBERT LUTHULI STREET, JOIN R74, PASS MAPHUMULO, PASS KRANSKOP AND PROCEED WITH R74 PROCEED AND TURN LEFT INTO R33 PROCEED PASSING SEVEN OAK, PASS NEW HANOVER PROCEED WITH R33 AND TURN LEFT TO BHAMBATHA ROAD WHICH BECOMES DR CHOTA MOTALA ROAD BECOMING CHURCH STREET TURN LEFT TO PIETERMARITZBURG TAXI RANK (DROP OFF AND PICK UP PASSENGERS TO STANGER TAXI RANK USING THE SAME ROUTE).

12.4 STANGER TO MANGUZI FROM STANGER TAXI RANK AT THE CORNER OF CATO STREET AND BALCOMB STREET, TURN LEFT INTO BALCOMB STREET, TURN RIGHT INTO GLEDOWMILL ROAD, TURN LEFT INTO R102 PASSING MANDINI, GINGINDLOVU AND TURN LEFT INTO R66, TURN RIGHT INTO R102 TO MTHUNZINI, PASS MTUNZINI, PASS EMPANGENI USING R102 JOIN N2 TO MTUBATUBA PASS HLUHLUWE, PASS MKHUZE, TURN RIGHT INTO P552/1 PASS JOZINI PROCEED AND TURN RIGHT INTO P55/2 PROCEED TO OPHONDWENI AND DROP OFF PASSENGERS PROCEED AND JOIN R22, PROCEED UNTIL MANGUZI THEN TURN RIGHT INTO MANGUZI TAXI RANK (DROP OFF AND PICK UP PASSENGERS AND BACK TO STANGER TAXI RANK)



LGKZNG06-2017-MAY

REGION: ALL

- 12.5 STANGER TO BALLITO BAY FROM STANGER TAXI RANK AT THE CORNER OF CATO AND BALCOMB STREET, TURN LEFT INTO BALCOMB STREET, TURN RIGHT INTO GLEDOWMILL ROAD, TURN RIGHT INTO R102 PASS NTSHAWINI, MELLVILLE, GROUTVILLE START PICKING UP AND DROPPING OFF AT ETETE PROCEED TO SHAKASKRAAL RAILWAY STATION (PICK AND DROP) PROCEED AND TURN LEFT INTO SALT ROCK ROAD CROSS N2 FREEWAY PROCEED PASS SIZANI SCHOOL, PASS SHELL GARAGE, PASS SALT ROCK HOTEL, JOIN DOLPHIN CRESCENT ROCK HOTEL, JOIN DOLPHIN CRESCENT PROCEED AND TURN RIGHT INTO COMPENSATION BEACH BOULEVARD ROAD PROCEED AND TURN INTO TAXI STOP NEXT TO SPAR (DROP OFF AND PICK UP PASSENGERS), RETURN USING COMPENSATION BEACH ROAD, TURN LEFT TO JOIN HAWKINS ROAD, LEFT INTO BALLITO DRIVE PASS CALTEX GARAGE PROCEED TO A TRAFFIC CIRCLE AND TURN LEFT INTO BALLITO BUSINESS PARK (DROP OFF AND PICK UP PASSENGERS) RETURN TO STANGER TAXI RANK USING BALLITO DRIVE TURN LEFT TO JOIN N2 PROCEED TURN LEFT TO JOIN SALT ROCK ROAD, TURN RIGHT TO JOIN R102 PASS UMHLALI POLICE STATION, PASS STANGER POLICE STATION JOIN ALBERT LUTHULI STREET, TURN RIGHT INTO BALCOMB STREET AND TURN LEFT INTO STANGER TAXI RANK (DROP OFF AND PICK UP PASSENGERS).
- 12.6 FROM STANGER TAXI RANK TURN LEFT INTO BELCOMB STREET TURN LEFT TO GLEDOW MILL TURN RIGHT INTO KING SHAKA STREET TURN LEFT INTO R74 PASS STANGER KEARSENEY, DROP OFF PASSENGERS PASS KWANYONGO SPAZA SHOP AT MADUNDUBE AND DROP OF PASSENGERS TURN LEFT TO GLENDALE ROAD PASSING NYASENI STORE TO EMKHAMBINI STOP AT MADUNDUBE, DROP OFF AND PICK UP AT RETURN TO STANGER TAXI RANK ON THE SAME ROUTE.
- 12.7 .STANGER TO BALLITO BAY.

FROM STANGER TAXI RANK AT THE CORNER OF CATO AND BALCOMB STREET, TURN LEFT INTO BALCOMB STREET, TURN RIGHT INTO GLEDOWMILL ROAD, TURN RIGHT INTO R102 PASS NTSHAWINI, MELLVILLE, GROUTVILLE START PICKING UP AND DROPPING OFF AT ETETE PROCEED TO SHAKASKRAAL RAILWAY STATION (PICK AND DROP) PROCEED AND TURN LEFT INTO SALT ROCK ROAD CROSS N2 FREEWAY PROCEED PASS SIZANI SCHOOL, PASS SHELL GARAGE, PASS SALT ROCK HOTEL ,JOIN DOLPHIN CRESCENT ROAD ,JOIN OCEAN DRIVE, JOIN DOLPHIN CRESCENT PROCEED AND TURN RIGHT INTO COMPENSATION BEACH BOULEVARD ROAD PROCEED AND TURN INTO TAXI STOP NEXT TO SPAR (DROP OFF AND PICK UP PASSENGERS), RETURN USING COMPENSATION BEACH ROAD , TURN LEFT TO JOIN HAWKINS ROAD, LEFT INTO BALLITO DRIVE PASS CALTEX GARAGE PROCEED TO A TRAFFIC CIRCLE AND TURN LEFT INTO BALLITO BUSINESS PARK (DROP OFF AND PICK UP PASSENGERS) RETURN TO STANGER TAXI RANK USING BALLITO DRIVE TURN LEFT TO JOIN N2 PROCEED TURN LEFT TO JOIN SALT ROCK ROAD, TURN RIGHT TO JOIN R102 PASS UMHLALI POLICE STATION, PASS STANGER POLICE STATION JOIN ALBERT LUTHULI STREET , TURN RIGHT INTO BALCOMB STREET AND TURN LEFT INTO STANGER TAXI RANK (DROP OFF AND PICK UP PASSENGERS).

- 12.8 FROM STANGER TAXI RANK TURN LEFT INTO BALCOMB STREET, RIGHT INTO GLEDOW MILL ROAD TURN LEFT INTO R102 TURN RIGHT INTO R74 PROCEED TO BLYTHEDALE BEACH TO DROP OFF AND PICK UP PASSENGERS AND RETURN TO STANGER TAXI RANK ON THE SAMEROUTE.
- 12.9 FROM STANGER TAXI RANK, TURN RIGHT INTO GLEDOW MILL ROAD, TURN RIGHT INTO R102
 PROCEED ALONG R102,, TURN LEFT AND PASS GROUTVILLE CLINIC PASS ALDENVILLE PRIMARY
 SCHOOL PASS THE CHARLOTEDALE RAILWAY STATION, TURN LEFT TO CHARLOTEDALE INFORMAL
 SETTELMENT, PICK UP AND DROP PASSENGERS AND RETURN TO STANGER TAXI RANK ON THE SAME
 ROUTE.
- 12.10 FROM STANGER TAXI RANK RIGHT TO BALCOMB STREET LEFT TO CHIEF ALBERT STREET PROCEED PASSING STANGER POLICE STATION, TURN RIGHT TO R102 PASSING CRANBROOK ROAD PROCEED ALONG CRANBOOK ROAD AND PASS ZILUNGISELE PRIOMARY SCHOOL AND MGIGIMBE PRIMARY SCHOOL BOTH ON THE LEFT AND AT CRANBROOK PICK AND DROP PASSENGERS AND RETURN TO STANGER TAXI RANK ON THE SAME ROUTE.
- 12.11 FROM STANGER TAXI RANK RIGHT INTO BALCOMB STREET LEFT INTO GLEDOMILL ROAD, TURN RIGHT INTO KING SHAKA ROAD PROCEED ALONG DOESBURGH ROAD, TURN LEFT TO P10 PASS SHAKAMBULA PASS EMPUMELELO CLINIC LEFT INTO DORINGKOP DROP AND PICK UP PASSENGERS AND RETURN ON TO STANGER TAXI RANK ON THE SAME ROUTE.
- 12.12 FROM STANGER TAXI RANK, RIGHT BALCOMBE STREET, TURN LEFT TO CHIEF ALBERT LUTHULI STREET PROCEED PASSING STANGER POLICE STATION, TURN RIGHT TO R102 PROCEED ALONG R102, TURN RIGHT ON COMPENSATION ROAD PROCEED TO DRIEFONTEIN TAXI RANK DROP AND PICK UP PASSENGERS AND RETURN TO STANGER TAXI RANK ON THE SAME ROUTE.



LGKZNG06-2017-MAY

12.13	FROM STANGER TAXI RANK TURN LEFT TO BALCOMB STREET TURN RIGHT TO GLEDOW MILL TURN LEFT TO R102 NORTH, PROCEED STRAIGHT UNTIL TURN LEFT TO R34 TURN RIGHT TO UNNAMED ROAD AFTER MAXWELL TURN RIGHT TO COMMERCIAL ROAD AND TURN RIGHT INTO EMPANGENI B RANK. DROP OF AND PICK UP PASSENGERS AND RETURN TO STANGER TAXI RANK ON THE SAME ROUTE.
12.14	FROM STANGER TAXI RANK TURN LEFT TO BALCOMB TURN, RIGHT TO GLEDOW MILL ROAD, LEFT TO R102 TURN RIGHT TO JOIN R74 PROCEED STRAIGHT UNTIL YOU JOIN N2 SOUTH FREEWAY PROCEED AND TURN TO THE FIRST LEFT TURN OFF, TURN RIGHT TO D226 AND CROSS OVER N2 FREEWAY, TURN TO THE FIRST RIGHT PALM LAND PASSING B&B TO ETHEMBENI TWO DROP OFF AND PICK UP PASSENGERS AND RETURN TO STANGER TAXI RANK ON THE SAME ROUTE
12.15	FROM STANGER TAXI RANK TURN LEFT TO BALCOMB STREET TURN RIGHT INTO GLEDOW MILL ROAD CROSS R102 THEN PROCEED ALONG GLEDOW MILL ROAD PASSING GLEDOW SUGAR MILL DROP OFF PASSENGERS TO GLEDOW MINI MARKET AND DROP OFF AND PICK UP PASSENGERS PROCEED TO GLEDOW MILL MINI MARKET AND DROP OFF AND PICK UP PASSENGERS AND RETURN TO STANGER TAXI RANK IN THE SAME ROUTE.
12.16	FROM STANGER TAXI RANK TURN LEFT INTO BELCOMB STREET TURN LEFT INTO GLEDOW MILL ROUTE, RIGHT INTO KING SHAKA STREET LEFT INTO R74, PROCEED AND TURN LEFT INTO DURBAN STREET INTO GREYTOWN TAXI RANK DROP OFF AND PICK UP PASSENGERS RETURN TO STANGER TAXI RANK ON THE SAME ROUTE.
12.17	FROM STANGER TAXI RANK TURN INTO BALCOMB STREET TURN LEFT INTO CHIEF ALBERT STREET PASSING STANGER POLICE STATIONTURN RIGHT TO JOIN R102 PASSING NONHLEVU HIGH SCHOOL AT GROUTVILLE DROP OFF AND PICK UP PASSENGER AND TURN RIGHT TO D393 AT GROUTVILLE DROP OFF AND PICK UP PASSENGERS AND RETURN TO STANGER TAXI RANK ON THE SAME ROUTE.
12.18	FROM STANGER TAXI RANK TURN RIGHT TO BALCOMB STREET AND LEFT TO ALBERT LUTHULI STREET JOIN R102 PROCEED AND TURN RIGHT TO NOKUKHANYA LUTHULI STREET PASS LUTHULI MUSEUM, TURN LEFT AT THE T JUNCTION PASS THE GRAVE YARD AT MELANDA TO DROP OF AND PICK UP PASSENGERS AND RETURN TO STANGER TAXI RANK ON THE SAME ROUTE.
12.19	FROM STANGER TAXI RANK RIGHT INTO BALCOMB STREET LEFT INTO GLEDMILL ROAD, TURN RIGHT INTO KING SHAKA PROCEED INTO DOESBURG ROAD, LEFT INTO LINDELANI ROAD DROP OFF AND PICK UP PASSENGERS AND RETURN TO STANGER TAXI RANK ON THE SAME ROUTE.
12.20	FROM STANGER TAXI RANK LEFT ONTO BALCOMB STREET TURN RIGHT INTO GLEDOW MILL ROAD LEFT INTO R102 RIGHT INTO R74 PROCEED TO JOIN N2 NORTH FREEWAY PASS MTHUNZINI TOLL PLAZA, PROCEED UNTIL TURN RIGHT TO JOIN TO JOIN R618 TURN LEFT TO INYATHI ROAD AND TURN RIGHT INTO MTUBATUBA TAXI RANK, DROP OFF AND PICK UP RETURN TO STANGER TAXI RANK ON THE SAME ROUTE.
12.21	FROM STANGER TAXI RANK LEFT BALCOMB STREET, TURN RIGHT TO GLEDOW MILL ROAD TURN RIGHT TO R102 TURN RIGHT INTO NEW GEELERLAND AND DROP OFF AND PICK UP PASSENGERS AND RETURN TO STANGER TYAXI RANK ON THE SAME ROUTE.
12.22	FROM STANGER TAXI RANK TURN INTO BALCOMB STREET TURN LEFT INTO CHIEF ALBERT STREET PASSING STANGER POLICE STATION TURN INTO R102 TURN RIGHT INTO CEMETERY ROAD PROCEED TO NKOBONGO TOWNSHIP DROP OFF AND PICK UP PASSENGER AND RETURN TO STQANGER TAXI RANK ON THE SAME route.
12.23	FROM STANGER TAXI RANK TURN RIGHT TO BALCOMB STREET TURN LEFT INTO CHIEF ALBERT STREET PROCEED STANGER PASSING POLICE STATION JOIN R102 TURN RIGHT AT GLEDOW CROSSING AND TURN RIGHT INTO NTSHAWINI AREA THEN LEFT AT MAGANGA COTTAGE TO DROP AND PICK PASSENGERS AND RETURN TO STANGER TAXI RANK ON THE SAME.
12.24	FROM STANGER TAXI RANK TURN INTO BALCOMB STREET TURN RIGHT GELDOW MILL ROAD, TURN LEFT INTO R102, TURN LEFT TO DARNALL ROAD, TURN LEFT AND PROCEED NYATHIKAZI PROCEED TO NYATHIKAZI DROP OFF AND PICK UP PASSENGER AND RETURN TO STANGER TAXI RANK ON THE SAME ROUTE
12.25	FROM STANGER TAXI RANK LEFT TO BALCOMB STREET TURN LEFT TO GLEDOW MILL ROAD, TURN RIGHT TO KING SHAKA ROAD PROCEED ALONG DOESBURG ROAD TURN LEFT TO SANSOSI PICK UP AND DROP OFF PASSENGERS AND RETURN TO STANGER TAXI RANK ON THE SAME ROUTE.
12.26	FROM STANGER TAXI RANK TURN INTO BALCOMB STREET TURN LEFT INTO CHIEF ALBERT STREET PASSING STANGER POLICE STATION TURN INTO R102 INTO SHAKASKRAAL CBD TURN RIGHT INTO SCHOOL ROAD PROCEED TO NKOBONGO TOWNSHIP DROP OFF AND PICK UP PASSENGER AND RETURN TO STANGER TAXI RANK ON THE SAME ROUTE.



LGKZNG06-2017-MAY

	KE OF OTHER PARTY.
12.27	FROM STANGER TAXI RANK TURN LEFT TO BALCOMB STREET TURN LEFT INTO GLEDOW MILL RAOD TURN RIGHT INTO KING SHAKA, TURN LEFT INTO MAHATMA GANDI ROAD TURN RIGHT INTO CATO STREET ALONG SHAKAVILLE, DROP OFF PASSENGER AND PICK UP TURN LEFT TO BAUHINIA RIGHT INTO SHAKAVILLE STREET LEFT TO SCHOOL STREET LEFT TO MDIMA RIGHT TO MAFAVUKE, RIGHT TO NOBAMBA RIGHT TO MFECANE AND DROP OFF AND PICK UP PASSENGERS AND RETURN TO STANGER TAXI RANK ON THE SAME ROUTE.
12.28	FROM STANGER TAXI RANK TURN LEFT TO BALCOMB STREET TURN RIGHT TO GLEDOW MILL ROAD PROCEED AND TURN RIGHT TO JOIN R102 ALONG R102 TURN LEFT SALT ROCK ROAD AND CROSSOVER N2 FREEWAY INTO SHEFIELD BEACH ROAD PROCEED SHEFIELD BEACH ROAD DROP OFF PASSENGERS PASSING CBD TO BP GARAGE TO SHEFIELD BEACH DROP OFF AND PICK UP PASSENGERS AND RETURN TO STANGER TAXI RANK ON THE SAME ROUTE.
12.29	FROM STANGER TAXI RANK TURN INTO BALCOMB STREET TURN LEFT INTO CHIEF ALBERT STREET PASSING STANGER POLICE STATION TURN INTO R102 TURN RIGHT TO ZIHLABATHINI PASSING LLOYD SCHOOL TURN LEFT PROCEED TO SHOMBELA TOWNSHIP DROP OFF AND PICK UP PASSENGER AND RETURN TO STANGER TAXI RANK ON THE SAME ROUTE.
12.30	FROM STANGER TAXI RANK TURN LEFT INTO BALCOMB STREET TURN RIGHT INTO GLEDOW MILL ROAD, TURN LEFT INTO R102 PROCEED, TURN LEFT BDWOOD ROAD PASS BP GARAGE PROCEED HLOMENDLINI TOWNSHIP DROP OF AND PICK UP PASSENGERS AND RETURN TO STANGER TAXI RANK ON THE SAME ROUTE.
12.31	FROM STANGER TAXI RANK TURN INTO BALCOMB STREET TURN LEFT INTO CHIEF ALBERT LUTHULI PROCEED PASSING STANGER POLICE STATION TURN RIGHT R102 PROCEED TUR4 RIGHT TETE TOWNSHIP DROP OFF AND PICK UP PASSENGER AND RETURN TO STANGER TAXI RANK ON THE SAME ROUTE.
12.32	FROM STANGER TAXI RANK TURN LEFT TO BALCOMB STREET TURN RIGHT TO R102, TURN LEFT BEFORE PASSING GROUTVILLE HIGH SCHOOL THEN INTO D226 AT THEMBENI ONE (MJOSTY STOP) TO DROP OFF AND PICK UP PASSENGERS AND RETURN TO STANGER TAXI RANK ON THE SAME ROUTE.
12.33	FROM STANGER TAXI RANK LEFT INTO BALCOMB STREET TURN LEFT INTO CHIEF ALBERT LUTHULI STREET PROCEED PASSING STANGER POLICE STATION TURN RIGHT TO JOIN R102 TURN LEFT TINLEY MANOR ROAD PASS UNDERNEATH THE BRIDGE PROCEED STRAIGHT TO TINLEY MANOR PICK UP AND DROP OFF AND PICK UP PASSENGERS AND RETURN TO STANGER TAXI RANK ON THE SAME ROUTE.

3)



GAZETTE

LGKZNG06-2017-MAY

REGION: ALL

Application Number: APP0084814

Applicant: BH KHUMALO ID NO. 4007205400089

Association: STANGER TAXI OWNERS ASSOCIATION

Existing Licence Holder: NOT APPLICABLE

ID NO. NOT APPLICABLE

Type of application: NEW OPERATING LICENCE

Vehicle Type: MINIBUS

11) Region: ILEMBE

2) Gazette Number: LGKZNG06-2017-MAY

4) **Applicant Address:** P O BOX 4555 KWADUKU7A KWAZULU NATAL 4450

Existing Licence Holder Address: 6)

NOT APPLICABLE

8) **Operating Licence Number: NOTAVAILABLE**

10) 1 X 15 (SEATED) + 0 (STANDING)

12.1 STANGER TO DARNAL.

> FROM STANGER TAXI RANK AT THE CORNER OF CATO STREET AND BALCOMB STREET, TURN LEFT INTO BALCOMB STREET, TURN RIGHT INTO GLEDOWMILL ROAD, TURN LEFT INTO R102 TURN LEFT INTO D 159 CROSS RAILWAY BRIDGE (PICK AND DROP PASSENGERS) PROCEED AND TURN RIGHT, CROSS A BRIDGE TOWARDS HULLET SUGARMILL DROP OFF AND PICK UP PASSENGERS AT THE CORNER OF NALLAH AND SAMARDEE ROAD IN DARNAL

122 STANGER TO MANDEN

> IFROM STANGER TAXI RANK AT THE CORNER OF CATO AND BALCOMB STREET, TURN LEFT INTO BALCOMB STREET, TURN RIGHT INTO GLEDOWMILL ROAD, TURN LEFT TO JOIN R102 PROCEED PASSING NEWGEUDELAND, DARNAL, ZINKWAZI, FORT PEARSON TUGELA, TURN LEFT TO JOIN D 258 PROCEED AND TURN RIGHT INTO P459 PROCEED AND TURN LEFT AT THE SET OF ROBOTS, PROCEED AND TURN LEFT INTO MANDENI TAXI RANK, DROP OFF PASSENGERS AND PICK UP PASSENGERS TO STANGER TAXI RANK USING THE SAME ROUTE.

12.3 STANGER TO PIETERMARITZBURG.

> FROM STANGER TAXI RANK RIGHT AT THE CORNER OF CATO AND BALCOMB STREET, TURN RIGHT INTO BALCOMB STREET, TURN LEFT INTO CATO STREET, TURN RIGHT INTO MAHTMA GHANDI STREET WHICH BECOMES ALBERT LUTHULI STREET, JOIN R74, PASS MAPHUMULO, PASS KRANSKOP AND PROCEED WITH R74 PROCEED AND TURN LEFT INTO R33 PROCEED PASSING SEVEN OAK, PASS NEW HANOVER PROCEED WITH R33 AND TURN LEFT TO BHAMBATHA ROAD WHICH BECOMES DR CHOTA MOTALA ROAD BECOMING CHURCH STREET TURN LEFT TO PIETERMARITZBURG TAXI RANK (DROP OFF AND PICK UP PASSENGERS TO STANGER TAXI RANK USING THE SAME ROUTE)

STANGER TO MANGUZI FROM STANGER TAXI RANK AT THE CORNER OF CATO STREET AND BALCOMB 12.4 STREET, TURN LEFT INTO BALCOMB STREET, TURN RIGHT INTO GLEDOWMILL ROAD, TURN LEFT INTO R102 PASSING MANDINI ,GINGINDLOVU AND TURN LEFT INTO R66, TURN RIGHT INTO R102 TO MTHUNZINI, PASS MTUNZINI , PASS EMPANGENI USING R102 JOIN N2 TO MTUBATUBA PASS HLUHLUWE, PASS MKHUZE, TURN RIGHT INTO P522/1 PASS JOZINI PROCEED AND TURN RIGHT INTO P55/2 PROCEED TO OPHONDWENI AND DROP OFF PASSENGERS PROCEED AND JOIN R22, PROCEED UNTIL MANGUZI THEN TURN RIGHT INTO MANGUZI TAXI RANK(DROP OFF AND PICK UP PASSENGERS AND BACK TO STANGER TAXI RANK)



LGKZNG06-2017-MAY

REGION: ALL

- 12.5 STANGER TO BALLITO BAY FROM STANGER TAXI RANK AT THE CORNER OF CATO AND BALCOMB STREET, TURN LEFT INTO BALCOMB STREET, TURN RIGHT INTO GLEDOWMILL ROAD, TURN RIGHT INTO R102 PASS NTSHAWINI, MELLVILLE, GROUTVILLE START PICKING UP AND DROPPING OFF AT ETETE PROCEED TO SHAKASKRAAL RAILWAY STATION (PICK AND DROP) PROCEED AND TURN LEFT INTO SALT ROCK ROAD CROSS N2 FREEWAY PROCEED PASS SIZANI SCHOOL, PASS SHELL GARAGE, PASS SALT ROCK HOTEL ,JOIN DOLPHIN CRESCENT ROAD ,JOIN OCEAN DRIVE, JOIN DOLPHIN CRESCENT PROCEED AND TURN RIGHT INTO COMPENSATION BEACH BOULEVARD ROAD PROCEED AND TURN INTO TAXI STOP NEXT TO SPAR (DROP OFF AND PICK UP PASSENGERS), RETURN USING COMPENSATION BEACH ROAD , TURN LEFT TO JOIN HAWKINS ROAD, LEFT INTO BALLITO DRIVE PASS CALTEX GARAGE PROCEED TO A TRAFFIC CIRCLE AND TURN LEFT INTO BALLITO BUSINESS PARK (DROP OFF AND PICK UP PASSENGERS) RETURN TO STANGER TAXI RANK USING BALLITO DRIVE TURN LEFT TO JOIN N2 PROCEED TURN LEFT TO JOIN SALT ROCK ROAD, TURN RIGHT TO JOIN R102 PASS UMHLALI POLICE STATION, PASS STANGER POLICE STATION JOIN ALBERT LUTHULI STREET , TURN RIGHT INTO BALCOMB STREET AND TURN LEFT INTO STANGER TAXI RANK (DROP OFF AND PICK UP PASSENGERS).
- 12.6 FROM STANGER TAXI RANK TURN LEFT INTO BELCOMB STREET TURN LEFT TO GLEDOW MILL TURN RIGHT INTO KING SHAKA STREET TURN LEFT INTO R74 PASS STANGER KEARSENEY, DROP OFF PASSENGERS PASS KWANYONGO SPAZA SHOP AT MADUNDUBE AND DROP OF PASSENGERS TURN LEFT TO GLENDALE ROAD PASSING NYASENI STORE TO EMKHAMBINI STOP AT MADUNDUBE, DROP OFF AND PICK UP AT RETURN TO STANGER TAXI RANK ON THE SAME ROUTE.
- 12.7 .STANGER TO BALLITO BAY.

FROM STANGER TAXI RANK AT THE CORNER OF CATO AND BALCOMB STREET, TURN LEFT INTO BALCOMB STREET, TURN RIGHT INTO GLEDOWMILL ROAD, TURN RIGHT INTO R102 PASS NTSHAWINI, MELLVILLE, GROUTVILLE START PICKING UP AND DROPPING OFF AT ETETE PROCEED TO SHAKASKRAAL RAILWAY STATION (PICK AND DROP) PROCEED AND TURN LEFT INTO SALT ROCK ROAD CROSS N2 FREEWAY PROCEED PASS SIZANI SCHOOL, PASS SHELL GARAGE, PASS SALT ROCK HOTEL ,JOIN DOLPHIN CRESCENT ROAD ,JOIN OCEAN DRIVE, JOIN DOLPHIN CRESCENT PROCEED AND TURN RIGHT INTO COMPENSATION BEACH BOULEVARD ROAD PROCEED AND TURN INTO TAXI STOP NEXT TO SPAR (DROP OFF AND PICK UP PASSENGERS), RETURN USING COMPENSATION BEACH ROAD , TURN LEFT TO JOIN HAWKINS ROAD, LEFT INTO BALLITO DRIVE PASS CALTEX GARAGE PROCEED TO A TRAFFIC CIRCLE AND TURN LEFT INTO BALLITO BUSINESS PARK (DROP OFF AND PICK UP PASSENGERS) RETURN TO STANGER TAXI RANK USING BALLITO DRIVE TURN LEFT TO JOIN N2 PROCEED TURN LEFT TO JOIN SALT ROCK ROAD, TURN RIGHT TO JOIN R102 PASS UMHLALI POLICE STATION, PASS STANGER POLICE STATION JOIN ALBERT LUTHULI STREET , TURN RIGHT INTO BALCOMB STREET AND TURN LEFT INTO STANGER TAXI RANK (DROP OFF AND PICK UP PASSENGERS).

- 12.8 FROM STANGER TAXI RANK TURN LEFT INTO BALCOMB STREET, RIGHT INTO GLEDOW MILL ROAD TURN LEFT INTO R102 TURN RIGHT INTO R74 PROCEED TO BLYTHEDALE BEACH TO DROP OFF AND PICK UP PASSENGERS AND RETURN TO STANGER TAXI RANK ON THE SAMEROUTE.
- 12.9 FROM STANGER TAXI RANK, TURN RIGHT INTO GLEDOW MILL ROAD, TURN RIGHT INTO R102
 PROCEED ALONG R102,, TURN LEFT AND PASS GROUTVILLE CLINIC PASS ALDENVILLE PRIMARY
 SCHOOL PASS THE CHARLOTEDALE RAILWAY STATION, TURN LEFT TO CHARLOTEDALE INFORMAL
 SETTELMENT, PICK UP AND DROP PASSENGERS AND RETURN TO STANGER TAXI RANK ON THE SAME
 ROUTE.
- 12.10 FROM STANGER TAXI RANK RIGHT TO BALCOMB STREET LEFT TO CHIEF ALBERT STREET PROCEED PASSING STANGER POLICE STATION, TURN RIGHT TO R102 PASSING CRANBROOK ROAD PROCEED ALONG CRANBOOK ROAD AND PASS ZILUNGISELE PRIOMARY SCHOOL AND MGIGIMBE PRIMARY SCHOOL BOTH ON THE LEFT AND AT CRANBROOK PICK AND DROP PASSENGERS AND RETURN TO STANGER TAXI RANK ON THE SAME ROUTE.
- 12.11 FROM STANGER TAXI RANK RIGHT INTO BALCOMB STREET LEFT INTO GLEDOMILL ROAD, TURN RIGHT INTO KING SHAKA ROAD PROCEED ALONG DOESBURGH ROAD, TURN LEFT TO P10 PASS SHAKAMBULA PASS EMPUMELELO CLINIC LEFT INTO DORINGKOP DROP AND PICK UP PASSENGERS AND RETURN ON TO STANGER TAXI RANK ON THE SAME ROUTE.
- 12.12 FROM STANGER TAXI RANK, RIGHT BALCOMBE STREET, TURN LEFT TO CHIEF ALBERT LUTHULI STREET PROCEED PASSING STANGER POLICE STATION, TURN RIGHT TO R102 PROCEED ALONG R102, TURN RIGHT ON COMPENSATION ROAD PROCEED TO DRIEFONTEIN TAXI RANK DROP AND PICK UP PASSENGERS AND RETURN TO STANGER TAXI RANK ON THE SAME ROUTE.



LGKZNG06-2017-MAY

12.13	FROM STANGER TAXI RANK TURN LEFT TO BALCOMB STREET TURN RIGHT TO GLEDOW MILL TURN LEFT TO R102 NORTH, PROCEED STRAIGHT UNTIL TURN LEFT TO R34 TURN RIGHT TO UNNAMED ROAD AFTER MAXWELL TURN RIGHT TO COMMERCIAL ROAD AND TURN RIGHT INTO EMPANGENI B RANK. DROP OF AND PICK UP PASSENGERS AND RETURN TO STANGER TAXI RANK ON THE SAME ROUTE.
12.14	FROM STANGER TAXI RANK TURN LEFT TO BALCOMB TURN, RIGHT TO GLEDOW MILL ROAD, LEFT TO R102 TURN RIGHT TO JOIN R74 PROCEED STRAIGHT UNTIL YOU JOIN N2 SOUTH FREEWAY PROCEED AND TURN TO THE FIRST LEFT TURN OFF, TURN RIGHT TO D226 AND CROSS OVER N2 FREEWAY, TURN TO THE FIRST RIGHT PALM LAND PASSING B& B TO ETHEMBENI TWO DROP OFF AND PICK UP PASSENGERS AND RETURN TO STANGER TAXI RANK ON THE SAME ROUTE
12.15	FROM STANGER TAXI RANK TURN LEFT TO BALCOMB STREET TURN RIGHT INTO GLEDOW MILL ROAD CROSS R102 THEN PROCEED ALONG GLEDOW MILL ROAD PASSING GLEDOW SUGAR MILL DROP OFF PASSENGERS TO GLEDOW MINI MARKET AND DROP OFF AND PICK UP PASSENGERS PROCEED TO GLEDOW MILL MINI MARKET AND DROP OFF AND PICK UP PASSENGERS AND RETURN TO STANGER TAXI RANK IN THE SAME ROUTE.
12.16	FROM STANGER TAXI RANK TURN LEFT INTO BELCOMB STREET TURN LEFT INTO GLEDOW MILL ROUTE, RIGHT INTO KING SHAKA STREET LEFT INTO R74, PROCEED AND TURN LEFT INTO DURBAN STREET INTO GREYTOWN TAXI RANK DROP OFF AND PICK UP PASSENGERS RETURN TO STANGER TAXI RANK ON THE SAME ROUTE.
12.17	FROM STANGER TAXI RANK TURN INTO BALCOMB STREET TURN LEFT INTO CHIEF ALBERT STREET PASSING STANGER POLICE STATIONTURN RIGHT TO JOIN R102 PASSING NONHLEVU HIGH SCHOOL AT GROUTVILLE DROP OFF AND PICK UP PASSENGER AND TURN RIGHT TO D393 AT GROUTVILLE DROP OFF AND PICK UP PASSENGERS AND RETURN TO STANGER TAXI RANK ON THE SAME ROUTE.
12.18	FROM STANGER TAXI RANK TURN RIGHT TO BALCOMB STREET AND LEFT TO ALBERT LUTHULI STREET JOIN R102 PROCEED AND TURN RIGHT TO NOKUKHANYA LUTHULI STREET PASS LUTHULI MUSEUM, TURN LEFT AT THE T JUNCTION PASS THE GRAVE YARD AT MELANDA TO DROP OF AND PICK UP PASSENGERS AND RETURN TO STANGER TAXI RANK ON THE SAME ROUTE.
12.19	FROM STANGER TAXI RANK RIGHT INTO BALCOMB STREET LEFT INTO GLEDMILL ROAD, TURN RIGHT INTO KING SHAKA PROCEED INTO DOESBURG ROAD, LEFT INTO LINDELANI ROAD DROP OFF AND PICK UP PASSENGERS AND RETURN TO STANGER TAXI RANK ON THE SAME ROUTE.
12.20	FROM STANGER TAXI RANK LEFT ONTO BALCOMB STREET TURN RIGHT INTO GLEDOW MILL ROAD LEFT INTO R102 RIGHT INTO R74 PROCEED TO JOIN N2 NORTH FREEWAY PASS MTHUNZINI TOLL PLAZA, PROCEED UNTIL TURN RIGHT TO JOIN TO JOIN R618 TURN LEFT TO INYATHI ROAD AND TURN RIGHT INTO MTUBATUBA TAXI RANK, DROP OFF AND PICK UP RETURN TO STANGER TAXI RANK ON THE SAME ROUTE.
12.21	FROM STANGER TAXI RANK LEFT BALCOMB STREET, TURN RIGHT TO GLEDOW MILL ROAD TURN RIGHT TO R102 TURN RIGHT INTO NEW GEELERLAND AND DROP OFF AND PICK UP PASSENGERS AND RETURN TO STANGER TYAXI RANK ON THE SAME ROUTE.
12.22	FROM STANGER TAXI RANK TURN INTO BALCOMB STREET TURN LEFT INTO CHIEF ALBERT STREET PASSING STANGER POLICE STATION TURN INTO R102 TURN RIGHT INTO CEMETERY ROAD PROCEED TO NKOBONGO TOWNSHIP DROP OFF AND PICK UP PASSENGER AND RETURN TO STQANGER TAXI RANK ON THE SAME route.
12.23	FROM STANGER TAXI RANK TURN RIGHT TO BALCOMB STREET TURN LEFT INTO CHIEF ALBERT STREET PROCEED STANGER PASSING POLICE STATION JOIN R102 TURN RIGHT AT GLEDOW CROSSING AND TURN RIGHT INTO NTSHAWINI AREA THEN LEFT AT MAGANGA COTTAGE TO DROP AND PICK PASSENGERS AND RETURN TO STANGER TAXI RANK ON THE SAME.
12.24	FROM STANGER TAXI RANK TURN INTO BALCOMB STREET TURN RIGHT GELDOW MILL ROAD, TURN LEFT INTO R102, TURN LEFT TO DARNALL ROAD, TURN LEFT AND PROCEED NYATHIKAZI PROCEED TO NYATHIKAZI DROP OFF AND PICK UP PASSENGER AND RETURN TO STANGER TAXI RANK ON THE SAME ROUTE
12.25	FROM STANGER TAXI RANK LEFT TO BALCOMB STREET TURN LEFT TO GLEDOW MILL ROAD, TURN RIGHT TO KING SHAKA ROAD PROCEED ALONG DOESBURG ROAD TURN LEFT TO SANSOSI PICK UP AND DROP OFF PASSENGERS AND RETURN TO STANGER TAXI RANK ON THE SAME ROUTE.
12.26	FROM STANGER TAXI RANK TURN INTO BALCOMB STREET TURN LEFT INTO CHIEF ALBERT STREET PASSING STANGER POLICE STATION TURN INTO R102 INTO SHAKASKRAAL CBD TURN RIGHT INTO SCHOOL ROAD PROCEED TO NKOBONGO TOWNSHIP DROP OFF AND PICK UP PASSENGER AND RETURN TO STANGER TAXI RANK ON THE SAME ROUTE.



LGKZNG06-2017-MAY

12.27	FROM STANGER TAXI RANK TURN LEFT TO BALCOMB STREET TURN LEFT INTO GLEDOW MILL RAOD TURN RIGHT INTO KING SHAKA, TURN LEFT INTO MAHATMA GANDI ROAD TURN RIGHT INTO CATO STREET ALONG SHAKAVILLE, DROP OFF PASSENGER AND PICK UP TURN LEFT TO BAUHINIA RIGHT INTO SHAKAVILLE STREET LEFT TO SCHOOL STREET LEFT TO MDIMA RIGHT TO MAFAVUKE, RIGHT TO NOBAMBA RIGHT TO MFECANE AND DROP OFF AND PICK UP PASSENGERS AND RETURN TO STANGER TAXI RANK ON THE SAME ROUTE.
12.28	FROM STANGER TAXI RANK TURN LEFT TO BALCOMB STREET TURN RIGHT TO GLEDOW MILL ROAD PROCEED AND TURN RIGHT TO JOIN R102 ALONG R102 TURN LEFT SALT ROCK ROAD AND CROSSOVER N2 FREEWAY INTO SHEFIELD BEACH ROAD PROCEED SHEFIELD BEACH ROAD DROP OFF PASSENGERS PASSING CBD TO BP GARAGE TO SHEFIELD BEACH DROP OFF AND PICK UP PASSENGERS AND RETURN TO STANGER TAXI RANK ON THE SAME ROUTE.
12.29	FROM STANGER TAXI RANK TURN INTO BALCOMB STREET TURN LEFT INTO CHIEF ALBERT STREET PASSING STANGER POLICE STATION TURN INTO R102 TURN RIGHT TO ZIHLABATHINI PASSING LLOYD SCHOOL TURN LEFT PROCEED TO SHOMBELA TOWNSHIP DROP OFF AND PICK UP PASSENGER AND RETURN TO STANGER TAXI RANK ON THE SAME ROUTE.
12.30	FROM STANGER TAXI RANK TURN LEFT INTO BALCOMB STREET TURN RIGHT INTO GLEDOW MILL ROAD, TURN LEFT INTO R102 PROCEED, TURN LEFT BDWOOD ROAD PASS BP GARAGE PROCEED HLOMENDLINI TOWNSHIP DROP OF AND PICK UP PASSENGERS AND RETURN TO STANGER TAXI RANK ON THE SAME ROUTE.
12.31	FROM STANGER TAXI RANK TURN INTO BALCOMB STREET TURN LEFT INTO CHIEF ALBERT LUTHULI PROCEED PASSING STANGER POLICE STATION TURN RIGHT R102 PROCEED TUR4 RIGHT TETE TOWNSHIP DROP OFF AND PICK UP PASSENGER AND RETURN TO STANGER TAXI RANK ON THE SAME ROUTE.
12.32	FROM STANGER TAXI RANK LEFT INTO BALCOMB STREET TURN LEFT INTO CHIEF ALBERT LUTHULI STREET PROCEED PASSING STANGER POLICE STATION TURN RIGHT TO JOIN R102 TURN LEFT TINLEY MANOR ROAD PASS UNDERNEATH THE BRIDGE PROCEED STRAIGHT TO TINLEY MANOR PICK UP AND DROP OFF AND PICK UP PASSENGERS AND RETURN TO STANGER TAXI RANK ON THE SAME ROUTE.

2)

4)



GAZETTE

LGKZNG06-2017-MAY

REGION: ALL

Application Number: APP0084819

Applicant: BM NGCAMU 3) **ID NO.** 6809205671082

Association: STANGER TAXI OWNERS ASSOCIATION

Existing Licence Holder: NOT APPLICABLE

ID NO. NOT APPLICABLE

4450 **Existing Licence Holder Address:** 6)

NOT APPLICABLE

Applicant Address:

P O BOX 4555

KWADUKU7A KWAZULU NATAL

Type of application: NEW OPERATING LICENCE

8) **Operating Licence Number: NOTAVAILABLE**

Gazette Number: LGKZNG06-2017-MAY

Vehicle Type: MINIBUS

10) 1 X 15 (SEATED) + 0 (STANDING)

11) Region: ILEMBE

12.1 STANGER TO DARNAL.

> FROM STANGER TAXI RANK AT THE CORNER OF CATO STREET AND BALCOMB STREET, TURN LEFT INTO BALCOMB STREET, TURN RIGHT INTO GLEDOWMILL ROAD, TURN LEFT INTO R102 TURN LEFT INTO D 159 CROSS RAILWAY BRIDGE (PICK AND DROP PASSENGERS) PROCEED AND TURN RIGHT, CROSS A BRIDGE TOWARDS HULLET SUGARMILL DROP OFF AND PICK UP PASSENGERS AT THE CORNER OF NALLAH AND SAMARDEE ROAD IN DARNAL

122 STANGER TO MANDEN

> IFROM STANGER TAXI RANK AT THE CORNER OF CATO AND BALCOMB STREET, TURN LEFT INTO BALCOMB STREET, TURN RIGHT INTO GLEDOWMILL ROAD, TURN LEFT TO JOIN R102 PROCEED PASSING NEWGEUDELAND, DARNAL, ZINKWAZI, FORT PEARSON TUGELA, TURN LEFT TO JOIN D 258 PROCEED AND TURN RIGHT INTO P459 PROCEED AND TURN LEFT AT THE SET OF ROBOTS, PROCEED AND TURN LEFT INTO MANDENI TAXI RANK, DROP OFF PASSENGERS AND PICK UP PASSENGERS TO STANGER TAXI RANK USING THE SAME ROUTE.

12.3 STANGER TO PIETERMARITZBURG.

> FROM STANGER TAXI RANK RIGHT AT THE CORNER OF CATO AND BALCOMB STREET, TURN RIGHT INTO BALCOMB STREET, TURN LEFT INTO CATO STREET, TURN RIGHT INTO MAHTMA GHANDI STREET WHICH BECOMES ALBERT LUTHULI STREET, JOIN R74, PASS MAPHUMULO, PASS KRANSKOP AND PROCEED WITH R74 PROCEED AND TURN LEFT INTO R33 PROCEED PASSING SEVEN OAK, PASS NEW HANOVER PROCEED WITH R33 AND TURN LEFT TO BHAMBATHA ROAD WHICH BECOMES DR CHOTA MOTALA ROAD BECOMING CHURCH STREET TURN LEFT TO PIETERMARITZBURG TAXI RANK (DROP OFF AND PICK UP PASSENGERS TO STANGER TAXI RANK USING THE SAME ROUTE)

STANGER TO MANGUZI FROM STANGER TAXI RANK AT THE CORNER OF CATO STREET AND BALCOMB 12.4 STREET, TURN LEFT INTO BALCOMB STREET, TURN RIGHT INTO GLEDOWMILL ROAD, TURN LEFT INTO R102 PASSING MANDINI ,GINGINDLOVU AND TURN LEFT INTO R66, TURN RIGHT INTO R102 TO MTHUNZINI, PASS MTUNZINI , PASS EMPANGENI USING R102 JOIN N2 TO MTUBATUBA PASS HLUHLUWE, PASS MKHUZE, TURN RIGHT INTO P522/1 PASS JOZINI PROCEED AND TURN RIGHT INTO P55/2 PROCEED TO OPHONDWENI AND DROP OFF PASSENGERS PROCEED AND JOIN R22, PROCEED UNTIL MANGUZI THEN TURN RIGHT INTO MANGUZI TAXI RANK(DROP OFF AND PICK UP PASSENGERS AND BACK TO STANGER TAXI RANK)



LGKZNG06-2017-MAY

REGION: ALL

- 12.5 STANGER TO BALLITO BAY FROM STANGER TAXI RANK AT THE CORNER OF CATO AND BALCOMB STREET, TURN LEFT INTO BALCOMB STREET, TURN RIGHT INTO GLEDOWMILL ROAD, TURN RIGHT INTO R102 PASS NTSHAWINI, MELLVILLE, GROUTVILLE START PICKING UP AND DROPPING OFF AT ETETE PROCEED TO SHAKASKRAAL RAILWAY STATION (PICK AND DROP) PROCEED AND TURN LEFT INTO SALT ROCK ROAD CROSS N2 FREEWAY PROCEED PASS SIZANI SCHOOL, PASS SHELL GARAGE, PASS SALT ROCK HOTEL ,JOIN DOLPHIN CRESCENT ROAD ,JOIN OCEAN DRIVE, JOIN DOLPHIN CRESCENT PROCEED AND TURN RIGHT INTO COMPENSATION BEACH BOULEVARD ROAD PROCEED AND TURN INTO TAXI STOP NEXT TO SPAR (DROP OFF AND PICK UP PASSENGERS), RETURN USING COMPENSATION BEACH ROAD , TURN LEFT TO JOIN HAWKINS ROAD, LEFT INTO BALLITO DRIVE PASS CALTEX GARAGE PROCEED TO A TRAFFIC CIRCLE AND TURN LEFT INTO BALLITO BUSINESS PARK (DROP OFF AND PICK UP PASSENGERS) RETURN TO STANGER TAXI RANK USING BALLITO DRIVE TURN LEFT TO JOIN N2 PROCEED TURN LEFT TO JOIN SALT ROCK ROAD, TURN RIGHT TO JOIN R102 PASS UMHLALI POLICE STATION, PASS STANGER POLICE STATION JOIN ALBERT LUTHULI STREET , TURN RIGHT INTO BALCOMB STREET AND TURN LEFT INTO STANGER TAXI RANK (DROP OFF AND PICK UP PASSENGERS).
- 12.6 FROM STANGER TAXI RANK TURN LEFT INTO BELCOMB STREET TURN LEFT TO GLEDOW MILL TURN RIGHT INTO KING SHAKA STREET TURN LEFT INTO R74 PASS STANGER KEARSENEY, DROP OFF PASSENGERS PASS KWANYONGO SPAZA SHOP AT MADUNDUBE AND DROP OF PASSENGERS TURN LEFT TO GLENDALE ROAD PASSING NYASENI STORE TO EMKHAMBINI STOP AT MADUNDUBE, DROP OFF AND PICK UP AT RETURN TO STANGER TAXI RANK ON THE SAME ROUTE.
- 12.7 .STANGER TO BALLITO BAY.

FROM STANGER TAXI RANK AT THE CORNER OF CATO AND BALCOMB STREET, TURN LEFT INTO BALCOMB STREET, TURN RIGHT INTO GLEDOWMILL ROAD, TURN RIGHT INTO R102 PASS NTSHAWINI, MELLVILLE, GROUTVILLE START PICKING UP AND DROPPING OFF AT ETETE PROCEED TO SHAKASKRAAL RAILWAY STATION (PICK AND DROP) PROCEED AND TURN LEFT INTO SALT ROCK ROAD CROSS N2 FREEWAY PROCEED PASS SIZANI SCHOOL, PASS SHELL GARAGE, PASS SALT ROCK HOTEL ,JOIN DOLPHIN CRESCENT ROAD ,JOIN OCEAN DRIVE, JOIN DOLPHIN CRESCENT PROCEED AND TURN RIGHT INTO COMPENSATION BEACH BOULEVARD ROAD PROCEED AND TURN INTO TAXI STOP NEXT TO SPAR (DROP OFF AND PICK UP PASSENGERS), RETURN USING COMPENSATION BEACH ROAD , TURN LEFT TO JOIN HAWKINS ROAD, LEFT INTO BALLITO DRIVE PASS CALTEX GARAGE PROCEED TO A TRAFFIC CIRCLE AND TURN LEFT INTO BALLITO BUSINESS PARK (DROP OFF AND PICK UP PASSENGERS) RETURN TO STANGER TAXI RANK USING BALLITO DRIVE TURN LEFT TO JOIN N2 PROCEED TURN LEFT TO JOIN SALT ROCK ROAD, TURN RIGHT TO JOIN R102 PASS UMHLALI POLICE STATION, PASS STANGER POLICE STATION JOIN ALBERT LUTHULI STREET , TURN RIGHT INTO BALCOMB STREET AND TURN LEFT INTO STANGER TAXI RANK (DROP OFF AND PICK UP PASSENGERS).

- 12.8 FROM STANGER TAXI RANK TURN LEFT INTO BALCOMB STREET, RIGHT INTO GLEDOW MILL ROAD TURN LEFT INTO R102 TURN RIGHT INTO R74 PROCEED TO BLYTHEDALE BEACH TO DROP OFF AND PICK UP PASSENGERS AND RETURN TO STANGER TAXI RANK ON THE SAMEROUTE.
- 12.9 FROM STANGER TAXI RANK, TURN RIGHT INTO GLEDOW MILL ROAD, TURN RIGHT INTO R102
 PROCEED ALONG R102,, TURN LEFT AND PASS GROUTVILLE CLINIC PASS ALDENVILLE PRIMARY
 SCHOOL PASS THE CHARLOTEDALE RAILWAY STATION, TURN LEFT TO CHARLOTEDALE INFORMAL
 SETTELMENT, PICK UP AND DROP PASSENGERS AND RETURN TO STANGER TAXI RANK ON THE SAME
 ROUTE.
- 12.10 FROM STANGER TAXI RANK RIGHT TO BALCOMB STREET LEFT TO CHIEF ALBERT STREET PROCEED PASSING STANGER POLICE STATION, TURN RIGHT TO R102 PASSING CRANBROOK ROAD PROCEED ALONG CRANBOOK ROAD AND PASS ZILUNGISELE PRIOMARY SCHOOL AND MGIGIMBE PRIMARY SCHOOL BOTH ON THE LEFT AND AT CRANBROOK PICK AND DROP PASSENGERS AND RETURN TO STANGER TAXI RANK ON THE SAME ROUTE.
- 12.11 FROM STANGER TAXI RANK RIGHT INTO BALCOMB STREET LEFT INTO GLEDOMILL ROAD, TURN RIGHT INTO KING SHAKA ROAD PROCEED ALONG DOESBURGH ROAD, TURN LEFT TO P10 PASS SHAKAMBULA PASS EMPUMELELO CLINIC LEFT INTO DORINGKOP DROP AND PICK UP PASSENGERS AND RETURN ON TO STANGER TAXI RANK ON THE SAME ROUTE.
- 12.12 FROM STANGER TAXI RANK, RIGHT BALCOMBE STREET, TURN LEFT TO CHIEF ALBERT LUTHULI STREET PROCEED PASSING STANGER POLICE STATION, TURN RIGHT TO R102 PROCEED ALONG R102, TURN RIGHT ON COMPENSATION ROAD PROCEED TO DRIEFONTEIN TAXI RANK DROP AND PICK UP PASSENGERS AND RETURN TO STANGER TAXI RANK ON THE SAME ROUTE.



LGKZNG06-2017-MAY

12.13	FROM STANGER TAXI RANK TURN LEFT TO BALCOMB STREET TURN RIGHT TO GLEDOW MILL TURN LEFT TO R102 NORTH, PROCEED STRAIGHT UNTIL TURN LEFT TO R34 TURN RIGHT TO UNNAMED ROAD AFTER MAXWELL TURN RIGHT TO COMMERCIAL ROAD AND TURN RIGHT INTO EMPANGENI B RANK. DROP OF AND PICK UP PASSENGERS AND RETURN TO STANGER TAXI RANK ON THE SAME ROUTE.
12.14	FROM STANGER TAXI RANK TURN LEFT TO BALCOMB TURN, RIGHT TO GLEDOW MILL ROAD, LEFT TO R102 TURN RIGHT TO JOIN R74 PROCEED STRAIGHT UNTIL YOU JOIN N2 SOUTH FREEWAY PROCEED AND TURN TO THE FIRST LEFT TURN OFF, TURN RIGHT TO D226 AND CROSS OVER N2 FREEWAY, TURN TO THE FIRST RIGHT PALM LAND PASSING B&B TO ETHEMBENI TWO DROP OFF AND PICK UP PASSENGERS AND RETURN TO STANGER TAXI RANK ON THE SAME ROUTE
12.15	FROM STANGER TAXI RANK TURN LEFT TO BALCOMB STREET TURN RIGHT INTO GLEDOW MILL ROAD CROSS R102 THEN PROCEED ALONG GLEDOW MILL ROAD PASSING GLEDOW SUGAR MILL DROP OFF PASSENGERS TO GLEDOW MINI MARKET AND DROP OFF AND PICK UP PASSENGERS PROCEED TO GLEDOW MILL MINI MARKET AND DROP OFF AND PICK UP PASSENGERS AND RETURN TO STANGER TAXI RANK IN THE SAME ROUTE.
12.16	FROM STANGER TAXI RANK TURN LEFT INTO BELCOMB STREET TURN LEFT INTO GLEDOW MILL ROUTE, RIGHT INTO KING SHAKA STREET LEFT INTO R74, PROCEED AND TURN LEFT INTO DURBAN STREET INTO GREYTOWN TAXI RANK DROP OFF AND PICK UP PASSENGERS RETURN TO STANGER TAXI RANK ON THE SAME ROUTE.
12.17	FROM STANGER TAXI RANK TURN INTO BALCOMB STREET TURN LEFT INTO CHIEF ALBERT STREET PASSING STANGER POLICE STATIONTURN RIGHT TO JOIN R102 PASSING NONHLEVU HIGH SCHOOL AT GROUTVILLE DROP OFF AND PICK UP PASSENGER AND TURN RIGHT TO D393 AT GROUTVILLE DROP OFF AND PICK UP PASSENGERS AND RETURN TO STANGER TAXI RANK ON THE SAME ROUTE.
12.18	FROM STANGER TAXI RANK TURN RIGHT TO BALCOMB STREET AND LEFT TO ALBERT LUTHULI STREET JOIN R102 PROCEED AND TURN RIGHT TO NOKUKHANYA LUTHULI STREET PASS LUTHULI MUSEUM, TURN LEFT AT THE T JUNCTION PASS THE GRAVE YARD AT MELANDA TO DROP OF AND PICK UP PASSENGERS AND RETURN TO STANGER TAXI RANK ON THE SAME ROUTE.
12.19	FROM STANGER TAXI RANK RIGHT INTO BALCOMB STREET LEFT INTO GLEDMILL ROAD, TURN RIGHT INTO KING SHAKA PROCEED INTO DOESBURG ROAD, LEFT INTO LINDELANI ROAD DROP OFF AND PICK UP PASSENGERS AND RETURN TO STANGER TAXI RANK ON THE SAME ROUTE.
12.20	FROM STANGER TAXI RANK LEFT ONTO BALCOMB STREET TURN RIGHT INTO GLEDOW MILL ROAD LEFT INTO R102 RIGHT INTO R74 PROCEED TO JOIN N2 NORTH FREEWAY PASS MTHUNZINI TOLL PLAZA, PROCEED UNTIL TURN RIGHT TO JOIN TO JOIN R618 TURN LEFT TO INYATHI ROAD AND TURN RIGHT INTO MTUBATUBA TAXI RANK, DROP OFF AND PICK UP RETURN TO STANGER TAXI RANK ON THE SAME ROUTE.
12.21	FROM STANGER TAXI RANK LEFT BALCOMB STREET, TURN RIGHT TO GLEDOW MILL ROAD TURN RIGHT TO R102 TURN RIGHT INTO NEW GEELERLAND AND DROP OFF AND PICK UP PASSENGERS AND RETURN TO STANGER TYAXI RANK ON THE SAME ROUTE.
12.22	FROM STANGER TAXI RANK TURN INTO BALCOMB STREET TURN LEFT INTO CHIEF ALBERT STREET PASSING STANGER POLICE STATION TURN INTO R102 TURN RIGHT INTO CEMETERY ROAD PROCEED TO NKOBONGO TOWNSHIP DROP OFF AND PICK UP PASSENGER AND RETURN TO STQANGER TAXI RANK ON THE SAME route.
12.23	FROM STANGER TAXI RANK TURN RIGHT TO BALCOMB STREET TURN LEFT INTO CHIEF ALBERT STREET PROCEED STANGER PASSING POLICE STATION JOIN R102 TURN RIGHT AT GLEDOW CROSSING AND TURN RIGHT INTO NTSHAWINI AREA THEN LEFT AT MAGANGA COTTAGE TO DROP AND PICK PASSENGERS AND RETURN TO STANGER TAXI RANK ON THE SAME.
12.24	FROM STANGER TAXI RANK TURN INTO BALCOMB STREET TURN RIGHT GELDOW MILL ROAD, TURN LEFT INTO R102, TURN LEFT TO DARNALL ROAD, TURN LEFT AND PROCEED NYATHIKAZI PROCEED TO NYATHIKAZI DROP OFF AND PICK UP PASSENGER AND RETURN TO STANGER TAXI RANK ON THE SAME ROUTE
12.25	FROM STANGER TAXI RANK LEFT TO BALCOMB STREET TURN LEFT TO GLEDOW MILL ROAD, TURN RIGHT TO KING SHAKA ROAD PROCEED ALONG DOESBURG ROAD TURN LEFT TO SANSOSI PICK UP AND DROP OFF PASSENGERS AND RETURN TO STANGER TAXI RANK ON THE SAME ROUTE.
12.26	FROM STANGER TAXI RANK TURN INTO BALCOMB STREET TURN LEFT INTO CHIEF ALBERT STREET PASSING STANGER POLICE STATION TURN INTO R102 INTO SHAKASKRAAL CBD TURN RIGHT INTO SCHOOL ROAD PROCEED TO NKOBONGO TOWNSHIP DROP OFF AND PICK UP PASSENGER AND RETURN TO STANGER TAXI RANK ON THE SAME ROUTE.



LGKZNG06-2017-MAY

	TEOIOTI / TE
12.27	FROM STANGER TAXI RANK TURN LEFT TO BALCOMB STREET TURN LEFT INTO GLEDOW MILL RAOD TURN RIGHT INTO KING SHAKA, TURN LEFT INTO MAHATMA GANDI ROAD TURN RIGHT INTO CATO STREET ALONG SHAKAVILLE, DROP OFF PASSENGER AND PICK UP TURN LEFT TO BAUHINIA RIGHT INTO SHAKAVILLE STREET LEFT TO SCHOOL STREET LEFT TO MDIMA RIGHT TO MAFAVUKE, RIGHT TO NOBAMBA RIGHT TO MFECANE AND DROP OFF AND PICK UP PASSENGERS AND RETURN TO STANGER TAXI RANK ON THE SAME ROUTE.
12.28	FROM STANGER TAXI RANK TURN LEFT TO BALCOMB STREET TURN RIGHT TO GLEDOW MILL ROAD PROCEED AND TURN RIGHT TO JOIN R102 ALONG R102 TURN LEFT SALT ROCK ROAD AND CROSSOVER N2 FREEWAY INTO SHEFIELD BEACH ROAD PROCEED SHEFIELD BEACH ROAD DROP OFF PASSENGERS PASSING CBD TO BP GARAGE TO SHEFIELD BEACH DROP OFF AND PICK UP PASSENGERS AND RETURN TO STANGER TAXI RANK ON THE SAME ROUTE.
12.29	FROM STANGER TAXI RANK TURN INTO BALCOMB STREET TURN LEFT INTO CHIEF ALBERT STREET PASSING STANGER POLICE STATION TURN INTO R102 TURN RIGHT TO ZIHLABATHINI PASSING LLOYD SCHOOL TURN LEFT PROCEED TO SHOMBELA TOWNSHIP DROP OFF AND PICK UP PASSENGER AND RETURN TO STANGER TAXI RANK ON THE SAME ROUTE.
12.30	FROM STANGER TAXI RANK TURN LEFT INTO BALCOMB STREET TURN RIGHT INTO GLEDOW MILL ROAD, TURN LEFT INTO R102 PROCEED, TURN LEFT BDWOOD ROAD PASS BP GARAGE PROCEED HLOMENDLINI TOWNSHIP DROP OF AND PICK UP PASSENGERS AND RETURN TO STANGER TAXI RANK ON THE SAME ROUTE.
12.31	FROM STANGER TAXI RANK TURN INTO BALCOMB STREET TURN LEFT INTO CHIEF ALBERT LUTHULI PROCEED PASSING STANGER POLICE STATION TURN RIGHT R102 PROCEED TUR4 RIGHT TETE TOWNSHIP DROP OFF AND PICK UP PASSENGER AND RETURN TO STANGER TAXI RANK ON THE SAME ROUTE.
12.32	FROM STANGER TAXI RANK TURN LEFT TO BALCOMB STREET TURN RIGHT TO R102, TURN LEFT BEFORE PASSING GROUTVILLE HIGH SCHOOL THEN INTO D226 AT THEMBENI ONE (MJOSTY STOP) TO DROP OFF AND PICK UP PASSENGERS AND RETURN TO STANGER TAXI RANK ON THE SAME ROUTE.
12.33	FROM STANGER TAXI RANK LEFT INTO BALCOMB STREET TURN LEFT INTO CHIEF ALBERT LUTHULI STREET PROCEED PASSING STANGER POLICE STATION TURN RIGHT TO JOIN R102 TURN LEFT TINLEY MANOR ROAD PASS UNDERNEATH THE BRIDGE PROCEED STRAIGHT TO TINLEY MANOR PICK UP AND DROP OFF AND PICK UP PASSENGERS AND RETURN TO STANGER TAXI RANK ON THE SAME ROUTE.

3)



GAZETTE

LGKZNG06-2017-MAY

REGION: ALL

1) Application Number: APP0084820

Applicant: BM NGCAMU ID NO. 6809205671082

Association: STANGER TAXI OWNERS ASSOCIATION

5) Existing Licence Holder: NOT APPLICABLE

ID NO. NOT APPLICABLE

7) Type of application: NEW OPERATING LICENCE

9) Vehicle Type: MINIBUS

11) Region: ILEMBE

2) Gazette Number: LGKZNG06-2017-MAY

4) Applicant Address: P O BOX 4555 KWADUKUZA KWAZULU NATAL 4450

6) Existing Licence Holder Address:

NOT APPLICABLE

8) Operating Licence Number: NOTAVAILABLE

10) 1 X 15 (SEATED) + 0 (STANDING)

12.1 STANGER TO MANDEN.

IFROM STANGER TAXI RANK AT THE CORNER OF CATO AND BALCOMB STREET, TURN LEFT INTO BALCOMB STREET, TURN RIGHT INTO GLEDOWMILL ROAD, TURN LEFT TO JOIN R102 PROCEED PASSING NEWGEUDELAND, DARNAL, ZINKWAZI, FORT PEARSON TUGELA, TURN LEFT TO JOIN D 258 PROCEED AND TURN RIGHT INTO P459 PROCEED AND TURN LEFT AT THE SET OF ROBOTS, PROCEED AND TURN LEFT INTO MANDENI TAXI RANK, DROP OFF PASSENGERS AND PICK UP PASSENGERS TO STANGER TAXI RANK USING THE SAME ROUTE.

12.2 .STANGER TO PIETERMARITZBURG.

FROM STANGER TAXI RANK RIGHT AT THE CORNER OF CATO AND BALCOMB STREET, TURN RIGHT INTO BALCOMB STREET, TURN LEFT INTO CATO STREET, TURN RIGHT INTO MAHTMA GHANDI STREET WHICH BECOMES ALBERT LUTHULI STREET, JOIN R74, PASS MAPHUMULO, PASS KRANSKOP AND PROCEED WITH R74 PROCEED AND TURN LEFT INTO R33 PROCEED PASSING SEVEN OAK, PASS NEW HANOVER PROCEED WITH R33 AND TURN LEFT TO BHAMBATHA ROAD WHICH BECOMES DR CHOTA MOTALA ROAD BECOMING CHURCH STREET TURN LEFT TO PIETERMARITZBURG TAXI RANK (DROP OFF AND PICK UP PASSENGERS TO STANGER TAXI RANK USING THE SAME ROUTE).

12.3 STANGER TO DARNAL

FROM STANGER TAXI RANK AT THE CORNER OF CATO STREET AND BALCOMB STREET, TURN LEFT INTO BALCOMB STREET, TURN RIGHT INTO GLEDOWMILL ROAD, TURN LEFT INTO R102 TURN LEFT INTO D 159 CROSS RAILWAY BRIDGE (PICK AND DROP PASSENGERS) PROCEED AND TURN RIGHT, CROSS A BRIDGE TOWARDS HULLET SUGARMILL DROP OFF AND PICK UP PASSENGERS AT THE CORNER OF NALLAH AND SAMARDEE ROAD IN DARNAL.

12.4 STANGER TO MANGUZI FROM STANGER TAXI RANK AT THE CORNER OF CATO STREET AND BALCOMB STREET, TURN LEFT INTO BALCOMB STREET, TURN RIGHT INTO GLEDOWMILL ROAD, TURN LEFT INTO R102 PASSING MANDINI, GINGINDLOVU AND TURN LEFT INTO R66, TURN RIGHT INTO R102 TO MTHUNZINI, PASS MTUNZINI, PASS EMPANGENI USING R102 JOIN N2 TO MTUBATUBA PASS HLULUWE, PASS MKHUZE, TURN RIGHT INTO P522/1 PASS JOZINI PROCEED AND TURN RIGHT INTO P55/2 PROCEED TO OPHONDWENI AND DROP OFF PASSENGERS PROCEED AND JOIN R22, PROCEED UNTIL MANGUZI THEN TURN RIGHT INTO MANGUZI TAXI RANK (DROP OFF AND PICK UP PASSENGERS AND BACK TO STANGER TAXI RANK)



LGKZNG06-2017-MAY

REGION: ALL

- 12.5 STANGER TO BALLITO BAY FROM STANGER TAXI RANK AT THE CORNER OF CATO AND BALCOMB STREET, TURN LEFT INTO BALCOMB STREET, TURN RIGHT INTO GLEDOWMILL ROAD, TURN RIGHT INTO R102 PASS NTSHAWINI, MELLVILLE, GROUTVILLE START PICKING UP AND DROPPING OFF AT ETETE PROCEED TO SHAKASKRAAL RAILWAY STATION (PICK AND DROP) PROCEED AND TURN LEFT INTO SALT ROCK ROAD CROSS N2 FREEWAY PROCEED PASS SIZANI SCHOOL, PASS SHELL GARAGE, PASS SALT ROCK HOTEL, JOIN DOLPHIN CRESCENT ROCK HOTEL, JOIN DOLPHIN CRESCENT PROCEED AND TURN RIGHT INTO COMPENSATION BEACH BOULEVARD ROAD PROCEED AND TURN INTO TAXI STOP NEXT TO SPAR (DROP OFF AND PICK UP PASSENGERS), RETURN USING COMPENSATION BEACH ROAD, TURN LEFT TO JOIN HAWKINS ROAD, LEFT INTO BALLITO DRIVE PASS CALTEX GARAGE PROCEED TO A TRAFFIC CIRCLE AND TURN LEFT INTO BALLITO BUSINESS PARK (DROP OFF AND PICK UP PASSENGERS) RETURN TO STANGER TAXI RANK USING BALLITO DRIVE TURN LEFT TO JOIN N2 PROCEED TURN LEFT TO JOIN SALT ROCK ROAD, TURN RIGHT TO JOIN R102 PASS UMHLALI POLICE STATION, PASS STANGER POLICE STATION JOIN ALBERT LUTHULI STREET, TURN RIGHT INTO BALCOMB STREET AND TURN LEFT INTO STANGER TAXI RANK (DROP OFF AND PICK UP PASSENGERS).
- 12.6 FROM STANGER TAXI RANK TURN LEFT INTO BELCOMB STREET TURN LEFT TO GLEDOW MILL TURN RIGHT INTO KING SHAKA STREET TURN LEFT INTO R74 PASS STANGER KEARSENEY, DROP OFF PASSENGERS PASS KWANYONGO SPAZA SHOP AT MADUNDUBE AND DROP OF PASSENGERS TURN LEFT TO GLENDALE ROAD PASSING NYASENI STORE TO EMKHAMBINI STOP AT MADUNDUBE, DROP OFF AND PICK UP AT RETURN TO STANGER TAXI RANK ON THE SAME ROUTE.
- 12.7 .STANGER TO BALLITO BAY.

FROM STANGER TAXI RANK AT THE CORNER OF CATO AND BALCOMB STREET, TURN LEFT INTO BALCOMB STREET, TURN RIGHT INTO GLEDOWMILL ROAD, TURN RIGHT INTO R102 PASS NTSHAWINI, MELLVILLE, GROUTVILLE START PICKING UP AND DROPPING OFF AT ETETE PROCEED TO SHAKASKRAAL RAILWAY STATION (PICK AND DROP) PROCEED AND TURN LEFT INTO SALT ROCK ROAD CROSS N2 FREEWAY PROCEED PASS SIZANI SCHOOL, PASS SHELL GARAGE, PASS SALT ROCK HOTEL ,JOIN DOLPHIN CRESCENT ROAD ,JOIN OCEAN DRIVE, JOIN DOLPHIN CRESCENT PROCEED AND TURN RIGHT INTO COMPENSATION BEACH BOULEVARD ROAD PROCEED AND TURN INTO TAXI STOP NEXT TO SPAR (DROP OFF AND PICK UP PASSENGERS), RETURN USING COMPENSATION BEACH ROAD , TURN LEFT TO JOIN HAWKINS ROAD, LEFT INTO BALLITO DRIVE PASS CALTEX GARAGE PROCEED TO A TRAFFIC CIRCLE AND TURN LEFT INTO BALLITO BUSINESS PARK (DROP OFF AND PICK UP PASSENGERS) RETURN TO STANGER TAXI RANK USING BALLITO DRIVE TURN LEFT TO JOIN N2 PROCEED TURN LEFT TO JOIN SALT ROCK ROAD, TURN RIGHT TO JOIN R102 PASS UMHLALI POLICE STATION, PASS STANGER POLICE STATION JOIN ALBERT LUTHULI STREET , TURN RIGHT INTO BALCOMB STREET AND TURN LEFT INTO STANGER TAXI RANK (DROP OFF AND PICK UP PASSENGERS).

- 12.8 FROM STANGER TAXI RANK TURN LEFT INTO BALCOMB STREET, RIGHT INTO GLEDOW MILL ROAD TURN LEFT INTO R102 TURN RIGHT INTO R74 PROCEED TO BLYTHEDALE BEACH TO DROP OFF AND PICK UP PASSENGERS AND RETURN TO STANGER TAXI RANK ON THE SAMEROUTE.
- 12.9 FROM STANGER TAXI RANK, TURN RIGHT INTO GLEDOW MILL ROAD, TURN RIGHT INTO R102
 PROCEED ALONG R102,, TURN LEFT AND PASS GROUTVILLE CLINIC PASS ALDENVILLE PRIMARY
 SCHOOL PASS THE CHARLOTEDALE RAILWAY STATION, TURN LEFT TO CHARLOTEDALE INFORMAL
 SETTELMENT, PICK UP AND DROP PASSENGERS AND RETURN TO STANGER TAXI RANK ON THE SAME
 ROUTE.
- 12.10 FROM STANGER TAXI RANK RIGHT TO BALCOMB STREET LEFT TO CHIEF ALBERT STREET PROCEED PASSING STANGER POLICE STATION, TURN RIGHT TO R102 PASSING CRANBROOK ROAD PROCEED ALONG CRANBOOK ROAD AND PASS ZILUNGISELE PRIOMARY SCHOOL AND MGIGIMBE PRIMARY SCHOOL BOTH ON THE LEFT AND AT CRANBROOK PICK AND DROP PASSENGERS AND RETURN TO STANGER TAXI RANK ON THE SAME ROUTE.
- 12.11 FROM STANGER TAXI RANK RIGHT INTO BALCOMB STREET LEFT INTO GLEDOMILL ROAD, TURN RIGHT INTO KING SHAKA ROAD PROCEED ALONG DOESBURGH ROAD, TURN LEFT TO P10 PASS SHAKAMBULA PASS EMPUMELELO CLINIC LEFT INTO DORINGKOP DROP AND PICK UP PASSENGERS AND RETURN ON TO STANGER TAXI RANK ON THE SAME ROUTE.
- 12.12 FROM STANGER TAXI RANK, RIGHT BALCOMBE STREET, TURN LEFT TO CHIEF ALBERT LUTHULI STREET PROCEED PASSING STANGER POLICE STATION, TURN RIGHT TO R102 PROCEED ALONG R102, TURN RIGHT ON COMPENSATION ROAD PROCEED TO DRIEFONTEIN TAXI RANK DROP AND PICK UP PASSENGERS AND RETURN TO STANGER TAXI RANK ON THE SAME ROUTE.



LGKZNG06-2017-MAY

12.13	FROM STANGER TAXI RANK TURN LEFT TO BALCOMB STREET TURN RIGHT TO GLEDOW MILL TURN LEFT TO R102 NORTH, PROCEED STRAIGHT UNTIL TURN LEFT TO R34 TURN RIGHT TO UNNAMED ROAD AFTER MAXWELL TURN RIGHT TO COMMERCIAL ROAD AND TURN RIGHT INTO EMPANGENI B RANK. DROP OF AND PICK UP PASSENGERS AND RETURN TO STANGER TAXI RANK ON THE SAME ROUTE.
12.14	FROM STANGER TAXI RANK TURN LEFT TO BALCOMB TURN, RIGHT TO GLEDOW MILL ROAD, LEFT TO R102 TURN RIGHT TO JOIN R74 PROCEED STRAIGHT UNTIL YOU JOIN N2 SOUTH FREEWAY PROCEED AND TURN TO THE FIRST LEFT TURN OFF, TURN RIGHT TO D226 AND CROSS OVER N2 FREEWAY, TURN TO THE FIRST RIGHT PALM LAND PASSING B&B TO ETHEMBENI TWO DROP OFF AND PICK UP PASSENGERS AND RETURN TO STANGER TAXI RANK ON THE SAME ROUTE
12.15	FROM STANGER TAXI RANK TURN LEFT TO BALCOMB STREET TURN RIGHT INTO GLEDOW MILL ROAD CROSS R102 THEN PROCEED ALONG GLEDOW MILL ROAD PASSING GLEDOW SUGAR MILL DROP OFF PASSENGERS TO GLEDOW MINI MARKET AND DROP OFF AND PICK UP PASSENGERS PROCEED TO GLEDOW MILL MINI MARKET AND DROP OFF AND PICK UP PASSENGERS AND RETURN TO STANGER TAXI RANK IN THE SAME ROUTE.
12.16	FROM STANGER TAXI RANK TURN LEFT INTO BELCOMB STREET TURN LEFT INTO GLEDOW MILL ROUTE, RIGHT INTO KING SHAKA STREET LEFT INTO R74, PROCEED AND TURN LEFT INTO DURBAN STREET INTO GREYTOWN TAXI RANK DROP OFF AND PICK UP PASSENGERS RETURN TO STANGER TAXI RANK ON THE SAME ROUTE.
12.17	FROM STANGER TAXI RANK TURN INTO BALCOMB STREET TURN LEFT INTO CHIEF ALBERT STREET PASSING STANGER POLICE STATIONTURN RIGHT TO JOIN R102 PASSING NONHLEVU HIGH SCHOOL AT GROUTVILLE DROP OFF AND PICK UP PASSENGER AND TURN RIGHT TO D393 AT GROUTVILLE DROP OFF AND PICK UP PASSENGERS AND RETURN TO STANGER TAXI RANK ON THE SAME ROUTE.
12.18	FROM STANGER TAXI RANK TURN RIGHT TO BALCOMB STREET AND LEFT TO ALBERT LUTHULI STREET JOIN R102 PROCEED AND TURN RIGHT TO NOKUKHANYA LUTHULI STREET PASS LUTHULI MUSEUM, TURN LEFT AT THE T JUNCTION PASS THE GRAVE YARD AT MELANDA TO DROP OF AND PICK UP PASSENGERS AND RETURN TO STANGER TAXI RANK ON THE SAME ROUTE.
12.19	FROM STANGER TAXI RANK RIGHT INTO BALCOMB STREET LEFT INTO GLEDMILL ROAD, TURN RIGHT INTO KING SHAKA PROCEED INTO DOESBURG ROAD, LEFT INTO LINDELANI ROAD DROP OFF AND PICK UP PASSENGERS AND RETURN TO STANGER TAXI RANK ON THE SAME ROUTE.
12.20	FROM STANGER TAXI RANK LEFT ONTO BALCOMB STREET TURN RIGHT INTO GLEDOW MILL ROAD LEFT INTO R102 RIGHT INTO R74 PROCEED TO JOIN N2 NORTH FREEWAY PASS MTHUNZINI TOLL PLAZA, PROCEED UNTIL TURN RIGHT TO JOIN TO JOIN R618 TURN LEFT TO INYATHI ROAD AND TURN RIGHT INTO MTUBATUBA TAXI RANK, DROP OFF AND PICK UP RETURN TO STANGER TAXI RANK ON THE SAME ROUTE.
12.21	FROM STANGER TAXI RANK LEFT BALCOMB STREET, TURN RIGHT TO GLEDOW MILL ROAD TURN RIGHT TO R102 TURN RIGHT INTO NEW GEELERLAND AND DROP OFF AND PICK UP PASSENGERS AND RETURN TO STANGER TYAXI RANK ON THE SAME ROUTE.
12.22	FROM STANGER TAXI RANK TURN INTO BALCOMB STREET TURN LEFT INTO CHIEF ALBERT STREET PASSING STANGER POLICE STATION TURN INTO R102 TURN RIGHT INTO CEMETERY ROAD PROCEED TO NKOBONGO TOWNSHIP DROP OFF AND PICK UP PASSENGER AND RETURN TO STQANGER TAXI RANK ON THE SAME route.
12.23	FROM STANGER TAXI RANK TURN RIGHT TO BALCOMB STREET TURN LEFT INTO CHIEF ALBERT STREET PROCEED STANGER PASSING POLICE STATION JOIN R102 TURN RIGHT AT GLEDOW CROSSING AND TURN RIGHT INTO NTSHAWINI AREA THEN LEFT AT MAGANGA COTTAGE TO DROP AND PICK PASSENGERS AND RETURN TO STANGER TAXI RANK ON THE SAME.
12.24	FROM STANGER TAXI RANK TURN INTO BALCOMB STREET TURN RIGHT GELDOW MILL ROAD, TURN LEFT INTO R102, TURN LEFT TO DARNALL ROAD, TURN LEFT AND PROCEED NYATHIKAZI PROCEED TO NYATHIKAZI DROP OFF AND PICK UP PASSENGER AND RETURN TO STANGER TAXI RANK ON THE SAME ROUTE
12.25	FROM STANGER TAXI RANK LEFT TO BALCOMB STREET TURN LEFT TO GLEDOW MILL ROAD, TURN RIGHT TO KING SHAKA ROAD PROCEED ALONG DOESBURG ROAD TURN LEFT TO SANSOSI PICK UP AND DROP OFF PASSENGERS AND RETURN TO STANGER TAXI RANK ON THE SAME ROUTE.
12.26	FROM STANGER TAXI RANK TURN INTO BALCOMB STREET TURN LEFT INTO CHIEF ALBERT STREET PASSING STANGER POLICE STATION TURN INTO R102 INTO SHAKASKRAAL CBD TURN RIGHT INTO SCHOOL ROAD PROCEED TO NKOBONGO TOWNSHIP DROP OFF AND PICK UP PASSENGER AND RETURN TO STANGER TAXI RANK ON THE SAME ROUTE.



LGKZNG06-2017-MAY

	REGION. ALL
12.27	FROM STANGER TAXI RANK TURN LEFT TO BALCOMB STREET TURN LEFT INTO GLEDOW MILL RAOD TURN RIGHT INTO KING SHAKA, TURN LEFT INTO MAHATMA GANDI ROAD TURN RIGHT INTO CATO STREET ALONG SHAKAVILLE, DROP OFF PASSENGER AND PICK UP TURN LEFT TO BAUHINIA RIGHT INTO SHAKAVILLE STREET LEFT TO SCHOOL STREET LEFT TO MDIMA RIGHT TO MAFAVUKE, RIGHT TO NOBAMBA RIGHT TO MFECANE AND DROP OFF AND PICK UP PASSENGERS AND RETURN TO STANGER TAXI RANK ON THE SAME ROUTE.
12.28	FROM STANGER TAXI RANK TURN LEFT TO BALCOMB STREET TURN RIGHT TO GLEDOW MILL ROAD PROCEED AND TURN RIGHT TO JOIN R102 ALONG R102 TURN LEFT SALT ROCK ROAD AND CROSSOVER N2 FREEWAY INTO SHEFIELD BEACH ROAD PROCEED SHEFIELD BEACH ROAD DROP OFF PASSENGERS PASSING CBD TO BP GARAGE TO SHEFIELD BEACH DROP OFF AND PICK UP PASSENGERS AND RETURN TO STANGER TAXI RANK ON THE SAME ROUTE.
12.29	FROM STANGER TAXI RANK TURN INTO BALCOMB STREET TURN LEFT INTO CHIEF ALBERT STREET PASSING STANGER POLICE STATION TURN INTO R102 TURN RIGHT TO ZIHLABATHINI PASSING LLOYD SCHOOL TURN LEFT PROCEED TO SHOMBELA TOWNSHIP DROP OFF AND PICK UP PASSENGER AND RETURN TO STANGER TAXI RANK ON THE SAME ROUTE.
12.30	FROM STANGER TAXI RANK TURN LEFT INTO BALCOMB STREET TURN RIGHT INTO GLEDOW MILL ROAD, TURN LEFT INTO R102 PROCEED, TURN LEFT BDWOOD ROAD PASS BP GARAGE PROCEED HLOMENDLINI TOWNSHIP DROP OF AND PICK UP PASSENGERS AND RETURN TO STANGER TAXI RANK ON THE SAME ROUTE.
12.31	FROM STANGER TAXI RANK TURN INTO BALCOMB STREET TURN LEFT INTO CHIEF ALBERT LUTHULI PROCEED PASSING STANGER POLICE STATION TURN RIGHT R102 PROCEED TUR4 RIGHT TETE TOWNSHIP DROP OFF AND PICK UP PASSENGER AND RETURN TO STANGER TAXI RANK ON THE SAME ROUTE.
12.32	FROM STANGER TAXI RANK TURN LEFT TO BALCOMB STREET TURN RIGHT TO R102, TURN LEFT BEFORE PASSING GROUTVILLE HIGH SCHOOL THEN INTO D226 AT THEMBENI ONE (MJOSTY STOP) TO DROP OFF AND PICK UP PASSENGERS AND RETURN TO STANGER TAXI RANK ON THE SAME ROUTE.
12.33	FROM STANGER TAXI RANK LEFT INTO BALCOMB STREET TURN LEFT INTO CHIEF ALBERT LUTHULI STREET PROCEED PASSING STANGER POLICE STATION TURN RIGHT TO JOIN R102 TURN LEFT TINLEY MANOR ROAD PASS UNDERNEATH THE BRIDGE PROCEED STRAIGHT TO TINLEY MANOR PICK UP AND DROP OFF AND PICK UP PASSENGERS AND RETURN TO STANGER TAXI RANK ON THE SAME ROUTE.



LGKZNG06-2017-MAY

REGION: ALL

Application Number: APP0084857

Applicant: LN KHANYILE 3) ID NO. 6506070630082

Association: STANGER TAXI OWNERS ASSOCIATION

Existing Licence Holder: NOT APPLICABLE

ID NO. NOT APPLICABLE

Type of application: NEW OPERATING LICENCE

Vehicle Type: MINIBUS

11) Region: ILEMBE

Gazette Number: LGKZNG06-2017-MAY 2)

4) **Applicant Address:** P O BOX 4555 KWADUKU7A KWAZULU NATAL 4450

Existing Licence Holder Address: 6) NOT APPLICABLE

8) **Operating Licence Number: NOTAVAILABLE**

10) 1 X 15 (SEATED) + 0 (STANDING)

12.1 STANGER TO DARNAL.

> FROM STANGER TAXI RANK AT THE CORNER OF CATO STREET AND BALCOMB STREET, TURN LEFT INTO BALCOMB STREET, TURN RIGHT INTO GLEDOWMILL ROAD, TURN LEFT INTO R102 TURN LEFT INTO D 159 CROSS RAILWAY BRIDGE (PICK AND DROP PASSENGERS) PROCEED AND TURN RIGHT, CROSS A BRIDGE TOWARDS HULLET SUGARMILL DROP OFF AND PICK UP PASSENGERS AT THE CORNER OF NALLAH AND SAMARDEE ROAD IN DARNAL

122 STANGER TO MANDEN

> IFROM STANGER TAXI RANK AT THE CORNER OF CATO AND BALCOMB STREET, TURN LEFT INTO BALCOMB STREET, TURN RIGHT INTO GLEDOWMILL ROAD, TURN LEFT TO JOIN R102 PROCEED PASSING NEWGEUDELAND, DARNAL, ZINKWAZI, FORT PEARSON TUGELA, TURN LEFT TO JOIN D 258 PROCEED AND TURN RIGHT INTO P459 PROCEED AND TURN LEFT AT THE SET OF ROBOTS, PROCEED AND TURN LEFT INTO MANDENI TAXI RANK, DROP OFF PASSENGERS AND PICK UP PASSENGERS TO STANGER TAXI RANK USING THE SAME ROUTE.

12.3 STANGER TO PIETERMARITZBURG.

> FROM STANGER TAXI RANK RIGHT AT THE CORNER OF CATO AND BALCOMB STREET, TURN RIGHT INTO BALCOMB STREET, TURN LEFT INTO CATO STREET, TURN RIGHT INTO MAHTMA GHANDI STREET WHICH BECOMES ALBERT LUTHULI STREET, JOIN R74, PASS MAPHUMULO, PASS KRANSKOP AND PROCEED WITH R74 PROCEED AND TURN LEFT INTO R33 PROCEED PASSING SEVEN OAK, PASS NEW HANOVER PROCEED WITH R33 AND TURN LEFT TO BHAMBATHA ROAD WHICH BECOMES DR CHOTA MOTALA ROAD BECOMING CHURCH STREET TURN LEFT TO PIETERMARITZBURG TAXI RANK (DROP OFF AND PICK UP PASSENGERS TO STANGER TAXI RANK USING THE SAME ROUTE)

STANGER TO MANGUZI FROM STANGER TAXI RANK AT THE CORNER OF CATO STREET AND BALCOMB 12.4 STREET, TURN LEFT INTO BALCOMB STREET, TURN RIGHT INTO GLEDOWMILL ROAD, TURN LEFT INTO R102 PASSING MANDINI ,GINGINDLOVU AND TURN LEFT INTO R66, TURN RIGHT INTO R102 TO MTHUNZINI, PASS MTUNZINI , PASS EMPANGENI USING R102 JOIN N2 TO MTUBATUBA PASS HLUHLUWE, PASS MKHUZE, TURN RIGHT INTO P522/1 PASS JOZINI PROCEED AND TURN RIGHT INTO P55/2 PROCEED TO OPHONDWENI AND DROP OFF PASSENGERS PROCEED AND JOIN R22, PROCEED UNTIL MANGUZI THEN TURN RIGHT INTO MANGUZI TAXI RANK(DROP OFF AND PICK UP PASSENGERS AND BACK TO STANGER TAXI RANK)



LGKZNG06-2017-MAY

REGION: ALL

- 12.5 STANGER TO BALLITO BAY FROM STANGER TAXI RANK AT THE CORNER OF CATO AND BALCOMB STREET, TURN LEFT INTO BALCOMB STREET, TURN RIGHT INTO GLEDOWMILL ROAD, TURN RIGHT INTO R102 PASS NTSHAWINI, MELLVILLE, GROUTVILLE START PICKING UP AND DROPPING OFF AT ETETE PROCEED TO SHAKASKRAAL RAILWAY STATION (PICK AND DROP) PROCEED AND TURN LEFT INTO SALT ROCK ROAD CROSS N2 FREEWAY PROCEED PASS SIZANI SCHOOL, PASS SHELL GARAGE, PASS SALT ROCK HOTEL ,JOIN DOLPHIN CRESCENT ROAD ,JOIN OCEAN DRIVE, JOIN DOLPHIN CRESCENT PROCEED AND TURN RIGHT INTO COMPENSATION BEACH BOULEVARD ROAD PROCEED AND TURN INTO TAXI STOP NEXT TO SPAR (DROP OFF AND PICK UP PASSENGERS), RETURN USING COMPENSATION BEACH ROAD , TURN LEFT TO JOIN HAWKINS ROAD, LEFT INTO BALLITO DRIVE PASS CALTEX GARAGE PROCEED TO A TRAFFIC CIRCLE AND TURN LEFT INTO BALLITO BUSINESS PARK (DROP OFF AND PICK UP PASSENGERS) RETURN TO STANGER TAXI RANK USING BALLITO DRIVE TURN LEFT TO JOIN N2 PROCEED TURN LEFT TO JOIN SALT ROCK ROAD, TURN RIGHT TO JOIN R102 PASS UMHLALI POLICE STATION, PASS STANGER POLICE STATION JOIN ALBERT LUTHULI STREET , TURN RIGHT INTO BALCOMB STREET AND TURN LEFT INTO STANGER TAXI RANK (DROP OFF AND PICK UP PASSENGERS).
- 12.6 FROM STANGER TAXI RANK TURN LEFT INTO BELCOMB STREET TURN LEFT TO GLEDOW MILL TURN RIGHT INTO KING SHAKA STREET TURN LEFT INTO R74 PASS STANGER KEARSENEY, DROP OFF PASSENGERS PASS KWANYONGO SPAZA SHOP AT MADUNDUBE AND DROP OF PASSENGERS TURN LEFT TO GLENDALE ROAD PASSING NYASENI STORE TO EMKHAMBINI STOP AT MADUNDUBE, DROP OFF AND PICK UP AT RETURN TO STANGER TAXI RANK ON THE SAME ROUTE.
- 12.7 .STANGER TO BALLITO BAY.

FROM STANGER TAXI RANK AT THE CORNER OF CATO AND BALCOMB STREET, TURN LEFT INTO BALCOMB STREET, TURN RIGHT INTO GLEDOWMILL ROAD, TURN RIGHT INTO R102 PASS NTSHAWINI, MELLVILLE, GROUTVILLE START PICKING UP AND DROPPING OFF AT ETETE PROCEED TO SHAKASKRAAL RAILWAY STATION (PICK AND DROP) PROCEED AND TURN LEFT INTO SALT ROCK ROAD CROSS N2 FREEWAY PROCEED PASS SIZANI SCHOOL, PASS SHELL GARAGE, PASS SALT ROCK HOTEL, JOIN DOLPHIN CRESCENT ROAD, JOIN OCEAN DRIVE, JOIN DOLPHIN CRESCENT PROCEED AND TURN RIGHT INTO COMPENSATION BEACH BOULEVARD ROAD PROCEED AND TURN INTO TAXI STOP NEXT TO SPAR (DROP OFF AND PICK UP PASSENGERS), RETURN USING COMPENSATION BEACH ROAD, TURN LEFT TO JOIN HAWKINS ROAD, LEFT INTO BALLITO DRIVE PASS CALTEX GARAGE PROCEED TO A TRAFFIC CIRCLE AND TURN LEFT INTO BALLITO BUSINESS PARK (DROP OFF AND PICK UP PASSENGERS) RETURN TO STANGER TAXI RANK USING BALLITO DRIVE TURN LEFT TO JOIN N2 PROCEED TURN LEFT TO JOIN SALT ROCK ROAD, TURN RIGHT TO JOIN R102 PASS UMHLALI POLICE STATION, PASS STANGER POLICE STATION JOIN ALBERT LUTHULI STREET, TURN RIGHT INTO BALCOMB STREET AND TURN LEFT INTO STANGER TAXI RANK (DROP OFF AND PICK UP PASSENGERS).

- 12.8 FROM STANGER TAXI RANK TURN LEFT INTO BALCOMB STREET, RIGHT INTO GLEDOW MILL ROAD TURN LEFT INTO R102 TURN RIGHT INTO R74 PROCEED TO BLYTHEDALE BEACH TO DROP OFF AND PICK UP PASSENGERS AND RETURN TO STANGER TAXI RANK ON THE SAMEROUTE.
- 12.9 FROM STANGER TAXI RANK, TURN RIGHT INTO GLEDOW MILL ROAD, TURN RIGHT INTO R102
 PROCEED ALONG R102,, TURN LEFT AND PASS GROUTVILLE CLINIC PASS ALDENVILLE PRIMARY
 SCHOOL PASS THE CHARLOTEDALE RAILWAY STATION, TURN LEFT TO CHARLOTEDALE INFORMAL
 SETTELMENT, PICK UP AND DROP PASSENGERS AND RETURN TO STANGER TAXI RANK ON THE SAME
 ROUTE.
- 12.10 FROM STANGER TAXI RANK RIGHT TO BALCOMB STREET LEFT TO CHIEF ALBERT STREET PROCEED PASSING STANGER POLICE STATION, TURN RIGHT TO R102 PASSING CRANBROOK ROAD PROCEED ALONG CRANBOOK ROAD AND PASS ZILUNGISELE PRIOMARY SCHOOL AND MGIGIMBE PRIMARY SCHOOL BOTH ON THE LEFT AND AT CRANBROOK PICK AND DROP PASSENGERS AND RETURN TO STANGER TAXI RANK ON THE SAME ROUTE.
- 12.11 FROM STANGER TAXI RANK RIGHT INTO BALCOMB STREET LEFT INTO GLEDOMILL ROAD, TURN RIGHT INTO KING SHAKA ROAD PROCEED ALONG DOESBURGH ROAD, TURN LEFT TO P10 PASS SHAKAMBULA PASS EMPUMELELO CLINIC LEFT INTO DORINGKOP DROP AND PICK UP PASSENGERS AND RETURN ON TO STANGER TAXI RANK ON THE SAME ROUTE.
- 12.12 FROM STANGER TAXI RANK, RIGHT BALCOMBE STREET, TURN LEFT TO CHIEF ALBERT LUTHULI STREET PROCEED PASSING STANGER POLICE STATION, TURN RIGHT TO R102 PROCEED ALONG R102, TURN RIGHT ON COMPENSATION ROAD PROCEED TO DRIEFONTEIN TAXI RANK DROP AND PICK UP PASSENGERS AND RETURN TO STANGER TAXI RANK ON THE SAME ROUTE.



LGKZNG06-2017-MAY

12.13	FROM STANGER TAXI RANK TURN LEFT TO BALCOMB STREET TURN RIGHT TO GLEDOW MILL TURN LEFT TO R102 NORTH, PROCEED STRAIGHT UNTIL TURN LEFT TO R34 TURN RIGHT TO UNNAMED ROAD AFTER MAXWELL TURN RIGHT TO COMMERCIAL ROAD AND TURN RIGHT INTO EMPANGENI B RANK. DROP OF AND PICK UP PASSENGERS AND RETURN TO STANGER TAXI RANK ON THE SAME ROUTE.
12.14	FROM STANGER TAXI RANK TURN LEFT TO BALCOMB TURN, RIGHT TO GLEDOW MILL ROAD, LEFT TO R102 TURN RIGHT TO JOIN R74 PROCEED STRAIGHT UNTIL YOU JOIN N2 SOUTH FREEWAY PROCEED AND TURN TO THE FIRST LEFT TURN OFF, TURN RIGHT TO D226 AND CROSS OVER N2 FREEWAY, TURN TO THE FIRST RIGHT PALM LAND PASSING B&B TO ETHEMBENI TWO DROP OFF AND PICK UP PASSENGERS AND RETURN TO STANGER TAXI RANK ON THE SAME ROUTE
12.15	FROM STANGER TAXI RANK TURN LEFT TO BALCOMB STREET TURN RIGHT INTO GLEDOW MILL ROAD CROSS R102 THEN PROCEED ALONG GLEDOW MILL ROAD PASSING GLEDOW SUGAR MILL DROP OFF PASSENGERS TO GLEDOW MINI MARKET AND DROP OFF AND PICK UP PASSENGERS PROCEED TO GLEDOW MILL MINI MARKET AND DROP OFF AND PICK UP PASSENGERS AND RETURN TO STANGER TAXI RANK IN THE SAME ROUTE.
12.16	FROM STANGER TAXI RANK TURN LEFT INTO BELCOMB STREET TURN LEFT INTO GLEDOW MILL ROUTE, RIGHT INTO KING SHAKA STREET LEFT INTO R74, PROCEED AND TURN LEFT INTO DURBAN STREET INTO GREYTOWN TAXI RANK DROP OFF AND PICK UP PASSENGERS RETURN TO STANGER TAXI RANK ON THE SAME ROUTE.
12.17	FROM STANGER TAXI RANK TURN INTO BALCOMB STREET TURN LEFT INTO CHIEF ALBERT STREET PASSING STANGER POLICE STATIONTURN RIGHT TO JOIN R102 PASSING NONHLEVU HIGH SCHOOL AT GROUTVILLE DROP OFF AND PICK UP PASSENGER AND TURN RIGHT TO D393 AT GROUTVILLE DROP OFF AND PICK UP PASSENGERS AND RETURN TO STANGER TAXI RANK ON THE SAME ROUTE.
12.18	FROM STANGER TAXI RANK TURN RIGHT TO BALCOMB STREET AND LEFT TO ALBERT LUTHULI STREET JOIN R102 PROCEED AND TURN RIGHT TO NOKUKHANYA LUTHULI STREET PASS LUTHULI MUSEUM, TURN LEFT AT THE T JUNCTION PASS THE GRAVE YARD AT MELANDA TO DROP OF AND PICK UP PASSENGERS AND RETURN TO STANGER TAXI RANK ON THE SAME ROUTE.
12.19	FROM STANGER TAXI RANK RIGHT INTO BALCOMB STREET LEFT INTO GLEDMILL ROAD, TURN RIGHT INTO KING SHAKA PROCEED INTO DOESBURG ROAD, LEFT INTO LINDELANI ROAD DROP OFF AND PICK UP PASSENGERS AND RETURN TO STANGER TAXI RANK ON THE SAME ROUTE.
12.20	FROM STANGER TAXI RANK LEFT ONTO BALCOMB STREET TURN RIGHT INTO GLEDOW MILL ROAD LEFT INTO R102 RIGHT INTO R74 PROCEED TO JOIN N2 NORTH FREEWAY PASS MTHUNZINI TOLL PLAZA, PROCEED UNTIL TURN RIGHT TO JOIN TO JOIN R618 TURN LEFT TO INYATHI ROAD AND TURN RIGHT INTO MTUBATUBA TAXI RANK, DROP OFF AND PICK UP RETURN TO STANGER TAXI RANK ON THE SAME ROUTE.
12.21	FROM STANGER TAXI RANK LEFT BALCOMB STREET, TURN RIGHT TO GLEDOW MILL ROAD TURN RIGHT TO R102 TURN RIGHT INTO NEW GEELERLAND AND DROP OFF AND PICK UP PASSENGERS AND RETURN TO STANGER TYAXI RANK ON THE SAME ROUTE.
12.22	FROM STANGER TAXI RANK TURN INTO BALCOMB STREET TURN LEFT INTO CHIEF ALBERT STREET PASSING STANGER POLICE STATION TURN INTO R102 TURN RIGHT INTO CEMETERY ROAD PROCEED TO NKOBONGO TOWNSHIP DROP OFF AND PICK UP PASSENGER AND RETURN TO STQANGER TAXI RANK ON THE SAME route.
12.23	FROM STANGER TAXI RANK TURN RIGHT TO BALCOMB STREET TURN LEFT INTO CHIEF ALBERT STREET PROCEED STANGER PASSING POLICE STATION JOIN R102 TURN RIGHT AT GLEDOW CROSSING AND TURN RIGHT INTO NTSHAWINI AREA THEN LEFT AT MAGANGA COTTAGE TO DROP AND PICK PASSENGERS AND RETURN TO STANGER TAXI RANK ON THE SAME.
12.24	FROM STANGER TAXI RANK TURN INTO BALCOMB STREET TURN RIGHT GELDOW MILL ROAD, TURN LEFT INTO R102, TURN LEFT TO DARNALL ROAD, TURN LEFT AND PROCEED NYATHIKAZI PROCEED TO NYATHIKAZI DROP OFF AND PICK UP PASSENGER AND RETURN TO STANGER TAXI RANK ON THE SAME ROUTE
12.25	FROM STANGER TAXI RANK LEFT TO BALCOMB STREET TURN LEFT TO GLEDOW MILL ROAD, TURN RIGHT TO KING SHAKA ROAD PROCEED ALONG DOESBURG ROAD TURN LEFT TO SANSOSI PICK UP AND DROP OFF PASSENGERS AND RETURN TO STANGER TAXI RANK ON THE SAME ROUTE.
12.26	FROM STANGER TAXI RANK TURN INTO BALCOMB STREET TURN LEFT INTO CHIEF ALBERT STREET PASSING STANGER POLICE STATION TURN INTO R102 INTO SHAKASKRAAL CBD TURN RIGHT INTO SCHOOL ROAD PROCEED TO NKOBONGO TOWNSHIP DROP OFF AND PICK UP PASSENGER AND RETURN TO STANGER TAXI RANK ON THE SAME ROUTE.



LGKZNG06-2017-MAY

	REGION. ALL
12.27	FROM STANGER TAXI RANK TURN LEFT TO BALCOMB STREET TURN LEFT INTO GLEDOW MILL RAOD TURN RIGHT INTO KING SHAKA, TURN LEFT INTO MAHATMA GANDI ROAD TURN RIGHT INTO CATO STREET ALONG SHAKAVILLE, DROP OFF PASSENGER AND PICK UP TURN LEFT TO BAUHINIA RIGHT INTO SHAKAVILLE STREET LEFT TO SCHOOL STREET LEFT TO MDIMA RIGHT TO MAFAVUKE, RIGHT TO NOBAMBA RIGHT TO MFECANE AND DROP OFF AND PICK UP PASSENGERS AND RETURN TO STANGER TAXI RANK ON THE SAME ROUTE.
12.28	FROM STANGER TAXI RANK TURN LEFT TO BALCOMB STREET TURN RIGHT TO GLEDOW MILL ROAD PROCEED AND TURN RIGHT TO JOIN R102 ALONG R102 TURN LEFT SALT ROCK ROAD AND CROSSOVER N2 FREEWAY INTO SHEFIELD BEACH ROAD PROCEED SHEFIELD BEACH ROAD DROP OFF PASSENGERS PASSING CBD TO BP GARAGE TO SHEFIELD BEACH DROP OFF AND PICK UP PASSENGERS AND RETURN TO STANGER TAXI RANK ON THE SAME ROUTE.
12.29	FROM STANGER TAXI RANK TURN INTO BALCOMB STREET TURN LEFT INTO CHIEF ALBERT STREET PASSING STANGER POLICE STATION TURN INTO R102 TURN RIGHT TO ZIHLABATHINI PASSING LLOYD SCHOOL TURN LEFT PROCEED TO SHOMBELA TOWNSHIP DROP OFF AND PICK UP PASSENGER AND RETURN TO STANGER TAXI RANK ON THE SAME ROUTE.
12.30	FROM STANGER TAXI RANK TURN LEFT INTO BALCOMB STREET TURN RIGHT INTO GLEDOW MILL ROAD, TURN LEFT INTO R102 PROCEED, TURN LEFT BDWOOD ROAD PASS BP GARAGE PROCEED HLOMENDLINI TOWNSHIP DROP OF AND PICK UP PASSENGERS AND RETURN TO STANGER TAXI RANK ON THE SAME ROUTE.
12.31	FROM STANGER TAXI RANK TURN INTO BALCOMB STREET TURN LEFT INTO CHIEF ALBERT LUTHULI PROCEED PASSING STANGER POLICE STATION TURN RIGHT R102 PROCEED TUR4 RIGHT TETE TOWNSHIP DROP OFF AND PICK UP PASSENGER AND RETURN TO STANGER TAXI RANK ON THE SAME ROUTE.
12.32	FROM STANGER TAXI RANK TURN LEFT TO BALCOMB STREET TURN RIGHT TO R102, TURN LEFT BEFORE PASSING GROUTVILLE HIGH SCHOOL THEN INTO D226 AT THEMBENI ONE (MJOSTY STOP) TO DROP OFF AND PICK UP PASSENGERS AND RETURN TO STANGER TAXI RANK ON THE SAME ROUTE.
12.33	FROM STANGER TAXI RANK LEFT INTO BALCOMB STREET TURN LEFT INTO CHIEF ALBERT LUTHULI STREET PROCEED PASSING STANGER POLICE STATION TURN RIGHT TO JOIN R102 TURN LEFT TINLEY MANOR ROAD PASS UNDERNEATH THE BRIDGE PROCEED STRAIGHT TO TINLEY MANOR PICK UP AND DROP OFF AND PICK UP PASSENGERS AND RETURN TO STANGER TAXI RANK ON THE SAME ROUTE.

2)

4)

8)

3)



GAZETTE

LGKZNG06-2017-MAY

REGION: ALL

1) Application Number: APP0084859

Applicant: MH GUMEDE ID NO. 7612075363080

Association: STANGER TAXI OWNERS ASSOCIATION

5) Existing Licence Holder: NOT APPLICABLE

ID NO. NOT APPLICABLE

4450Existing Licence Holder Address:

Gazette Number: LGKZNG06-2017-MAY

Operating Licence Number: NOTAVAILABLE

NOT APPLICABLE

Applicant Address:

P O BOX 3984

KWADUKUZA KWAZULU NATAL

7) Type of application: NEW OPERATING LICENCE

10) 1 X 15 (SEATED) + 0 (STANDING)

9) Vehicle Type: MINIBUS

11) Region: ILEMBE

12.1 STANGER TO DARNAL.

FROM STANGER TAXI RANK AT THE CORNER OF CATO STREET AND BALCOMB STREET, TURN LEFT INTO BALCOMB STREET, TURN RIGHT INTO GLEDOWMILL ROAD, TURN LEFT INTO R102 TURN LEFT INTO D 159 CROSS RAILWAY BRIDGE (PICK AND DROP PASSENGERS) PROCEED AND TURN RIGHT, CROSS A BRIDGE TOWARDS HULLET SUGARMILL DROP OFF AND PICK UP PASSENGERS AT THE CORNER OF NALLAH AND SAMARDEE ROAD IN DARNAL.

12.2 STANGER TO MANDEN.

IFROM STANGER TAXI RANK AT THE CORNER OF CATO AND BALCOMB STREET, TURN LEFT INTO BALCOMB STREET, TURN RIGHT INTO GLEDOWMILL ROAD, TURN LEFT TO JOIN R102 PROCEED PASSING NEWGEUDELAND, DARNAL, ZINKWAZI, FORT PEARSON TUGELA, TURN LEFT TO JOIN D 258 PROCEED AND TURN RIGHT INTO P459 PROCEED AND TURN LEFT AT THE SET OF ROBOTS, PROCEED AND TURN LEFT INTO MANDENI TAXI RANK, DROP OFF PASSENGERS AND PICK UP PASSENGERS TO STANGER TAXI RANK USING THE SAME ROUTE.

12.3 .STANGER TO PIETERMARITZBURG.

FROM STANGER TAXI RANK RIGHT AT THE CORNER OF CATO AND BALCOMB STREET, TURN RIGHT INTO BALCOMB STREET, TURN LEFT INTO CATO STREET, TURN RIGHT INTO MAHTMA GHANDI STREET WHICH BECOMES ALBERT LUTHULI STREET, JOIN R74, PASS MAPHUMULO, PASS KRANSKOP AND PROCEED WITH R74 PROCEED AND TURN LEFT INTO R33 PROCEED PASSING SEVEN OAK, PASS NEW HANOVER PROCEED WITH R33 AND TURN LEFT TO BHAMBATHA ROAD WHICH BECOMES DR CHOTA MOTALA ROAD BECOMING CHURCH STREET TURN LEFT TO PIETERMARITZBURG TAXI RANK (DROP OFF AND PICK UP PASSENGERS TO STANGER TAXI RANK USING THE SAME ROUTE).

12.4 STANGER TO MANGUZI FROM STANGER TAXI RANK AT THE CORNER OF CATO STREET AND BALCOMB STREET, TURN LEFT INTO BALCOMB STREET, TURN RIGHT INTO GLEDOWMILL ROAD, TURN LEFT INTO R102 PASSING MANDINI, GINGINDLOVU AND TURN LEFT INTO R66, TURN RIGHT INTO R102 TO MTHUNZINI, PASS MTUNZINI, PASS EMPANGENI USING R102 JOIN N2 TO MTUBATUBA PASS HLUHLUWE, PASS MKHUZE, TURN RIGHT INTO P552/1 PASS JOZINI PROCEED AND TURN RIGHT INTO P55/2 PROCEED TO OPHONDWENI AND DROP OFF PASSENGERS PROCEED AND JOIN R22, PROCEED UNTIL MANGUZI THEN TURN RIGHT INTO MANGUZI TAXI RANK (DROP OFF AND PICK UP PASSENGERS AND BACK TO STANGER TAXI RANK)



LGKZNG06-2017-MAY

REGION: ALL

- STANGER TO BALLITO BAY FROM STANGER TAXI RANK AT THE CORNER OF CATO AND BALCOMB STREET, TURN LEFT INTO BALCOMB STREET, TURN RIGHT INTO GLEDOWMILL ROAD, TURN RIGHT INTO R102 PASS NTSHAWINI, MELLVILLE, GROUTVILLE START PICKING UP AND DROPPING OFF AT ETETE PROCEED TO SHAKASKRAAL RAILWAY STATION (PICK AND DROP) PROCEED AND TURN LEFT INTO SALT ROCK ROAD CROSS N2 FREEWAY PROCEED PASS SIZANI SCHOOL, PASS SHELL GARAGE, PASS SALT ROCK HOTEL ,JOIN DOLPHIN CRESCENT ROAD ,JOIN OCEAN DRIVE, JOIN DOLPHIN CRESCENT PROCEED AND TURN RIGHT INTO COMPENSATION BEACH BOULEVARD ROAD PROCEED AND TURN INTO TAXI STOP NEXT TO SPAR (DROP OFF AND PICK UP PASSENGERS), RETURN USING COMPENSATION BEACH ROAD , TURN LEFT TO JOIN HAWKINS ROAD, LEFT INTO BALLITO DRIVE PASS CALTEX GARAGE PROCEED TO A TRAFFIC CIRCLE AND TURN LEFT INTO BALLITO BUSINESS PARK (DROP OFF AND PICK UP PASSENGERS) RETURN TO STANGER TAXI RANK USING BALLITO DRIVE TURN LEFT TO JOIN N2 PROCEED TURN LEFT TO JOIN SALT ROCK ROAD, TURN RIGHT TO JOIN R102 PASS UMHLALI POLICE STATION, PASS STANGER POLICE STATION JOIN ALBERT LUTHULI STREET , TURN RIGHT INTO BALCOMB STREET AND TURN LEFT INTO STANGER TAXI RANK (DROP OFF AND PICK UP PASSENGERS).
- 12.6 FROM STANGER TAXI RANK TURN LEFT INTO BELCOMB STREET TURN LEFT TO GLEDOW MILL TURN RIGHT INTO KING SHAKA STREET TURN LEFT INTO R74 PASS STANGER KEARSENEY, DROP OFF PASSENGERS PASS KWANYONGO SPAZA SHOP AT MADUNDUBE AND DROP OF PASSENGERS TURN LEFT TO GLENDALE ROAD PASSING NYASENI STORE TO EMKHAMBINI STOP AT MADUNDUBE, DROP OFF AND PICK UP AT RETURN TO STANGER TAXI RANK ON THE SAME ROUTE.
- 12.7 .STANGER TO BALLITO BAY.

FROM STANGER TAXI RANK AT THE CORNER OF CATO AND BALCOMB STREET, TURN LEFT INTO BALCOMB STREET, TURN RIGHT INTO GLEDOWMILL ROAD, TURN RIGHT INTO R102 PASS NTSHAWINI, MELLVILLE, GROUTVILLE START PICKING UP AND DROPPING OFF AT ETETE PROCEED TO SHAKASKRAAL RAILWAY STATION (PICK AND DROP) PROCEED AND TURN LEFT INTO SALT ROCK ROAD CROSS N2 FREEWAY PROCEED PASS SIZANI SCHOOL, PASS SHELL GARAGE, PASS SALT ROCK HOTEL ,JOIN DOLPHIN CRESCENT ROAD ,JOIN OCEAN DRIVE, JOIN DOLPHIN CRESCENT PROCEED AND TURN RIGHT INTO COMPENSATION BEACH BOULEVARD ROAD PROCEED AND TURN INTO TAXI STOP NEXT TO SPAR (DROP OFF AND PICK UP PASSENGERS), RETURN USING COMPENSATION BEACH ROAD , TURN LEFT TO JOIN HAWKINS ROAD, LEFT INTO BALLITO DRIVE PASS CALTEX GARAGE PROCEED TO A TRAFFIC CIRCLE AND TURN LEFT INTO BALLITO BUSINESS PARK (DROP OFF AND PICK UP PASSENGERS) RETURN TO STANGER TAXI RANK USING BALLITO DRIVE TURN LEFT TO JOIN N2 PROCEED TURN LEFT TO JOIN SALT ROCK ROAD, TURN RIGHT TO JOIN R102 PASS UMHLALI POLICE STATION, PASS STANGER POLICE STATION JOIN ALBERT LUTHULI STREET , TURN RIGHT INTO BALCOMB STREET AND TURN LEFT INTO STANGER TAXI RANK (DROP OFF AND PICK UP PASSENGERS).

- 12.8 FROM STANGER TAXI RANK TURN LEFT INTO BALCOMB STREET, RIGHT INTO GLEDOW MILL ROAD TURN LEFT INTO R102 TURN RIGHT INTO R74 PROCEED TO BLYTHEDALE BEACH TO DROP OFF AND PICK UP PASSENGERS AND RETURN TO STANGER TAXI RANK ON THE SAMEROUTE.
- 12.9 FROM STANGER TAXI RANK, TURN RIGHT INTO GLEDOW MILL ROAD, TURN RIGHT INTO R102
 PROCEED ALONG R102,, TURN LEFT AND PASS GROUTVILLE CLINIC PASS ALDENVILLE PRIMARY
 SCHOOL PASS THE CHARLOTEDALE RAILWAY STATION, TURN LEFT TO CHARLOTEDALE INFORMAL
 SETTELMENT, PICK UP AND DROP PASSENGERS AND RETURN TO STANGER TAXI RANK ON THE SAME
 ROUTE.
- 12.10 FROM STANGER TAXI RANK RIGHT TO BALCOMB STREET LEFT TO CHIEF ALBERT STREET PROCEED PASSING STANGER POLICE STATION, TURN RIGHT TO R102 PASSING CRANBROOK ROAD PROCEED ALONG CRANBOOK ROAD AND PASS ZILUNGISELE PRIOMARY SCHOOL AND MGIGIMBE PRIMARY SCHOOL BOTH ON THE LEFT AND AT CRANBROOK PICK AND DROP PASSENGERS AND RETURN TO STANGER TAXI RANK ON THE SAME ROUTE.
- 12.11 FROM STANGER TAXI RANK RIGHT INTO BALCOMB STREET LEFT INTO GLEDOMILL ROAD, TURN RIGHT INTO KING SHAKA ROAD PROCEED ALONG DOESBURGH ROAD, TURN LEFT TO P10 PASS SHAKAMBULA PASS EMPUMELELO CLINIC LEFT INTO DORINGKOP DROP AND PICK UP PASSENGERS AND RETURN ON TO STANGER TAXI RANK ON THE SAME ROUTE.
- 12.12 FROM STANGER TAXI RANK, RIGHT BALCOMBE STREET, TURN LEFT TO CHIEF ALBERT LUTHULI STREET PROCEED PASSING STANGER POLICE STATION, TURN RIGHT TO R102 PROCEED ALONG R102, TURN RIGHT ON COMPENSATION ROAD PROCEED TO DRIEFONTEIN TAXI RANK DROP AND PICK UP PASSENGERS AND RETURN TO STANGER TAXI RANK ON THE SAME ROUTE.



LGKZNG06-2017-MAY

12.13	FROM STANGER TAXI RANK TURN LEFT TO BALCOMB STREET TURN RIGHT TO GLEDOW MILL TURN LEFT TO R102 NORTH, PROCEED STRAIGHT UNTIL TURN LEFT TO R34 TURN RIGHT TO UNNAMED ROAD AFTER MAXWELL TURN RIGHT TO COMMERCIAL ROAD AND TURN RIGHT INTO EMPANGENI B RANK. DROP OF AND PICK UP PASSENGERS AND RETURN TO STANGER TAXI RANK ON THE SAME ROUTE.				
12.14	FROM STANGER TAXI RANK TURN LEFT TO BALCOMB TURN, RIGHT TO GLEDOW MILL ROAD, LEFT TO R102 TURN RIGHT TO JOIN R74 PROCEED STRAIGHT UNTIL YOU JOIN N2 SOUTH FREEWAY PROCEED AND TURN TO THE FIRST LEFT TURN OFF, TURN RIGHT TO D226 AND CROSS OVER N2 FREEWAY, TURN TO THE FIRST RIGHT PALM LAND PASSING B& B TO ETHEMBENI TWO DROP OFF AND PICK UP PASSENGERS AND RETURN TO STANGER TAXI RANK ON THE SAME ROUTE				
12.15	FROM STANGER TAXI RANK TURN LEFT TO BALCOMB STREET TURN RIGHT INTO GLEDOW MILL ROAD CROSS R102 THEN PROCEED ALONG GLEDOW MILL ROAD PASSING GLEDOW SUGAR MILL DROP OFF PASSENGERS TO GLEDOW MINI MARKET AND DROP OFF AND PICK UP PASSENGERS PROCEED TO GLEDOW MILL MINI MARKET AND DROP OFF AND PICK UP PASSENGERS AND RETURN TO STANGER TAXI RANK IN THE SAME ROUTE.				
12.16	FROM STANGER TAXI RANK TURN LEFT INTO BELCOMB STREET TURN LEFT INTO GLEDOW MILL ROUTE, RIGHT INTO KING SHAKA STREET LEFT INTO R74, PROCEED AND TURN LEFT INTO DURBAN STREET INTO GREYTOWN TAXI RANK DROP OFF AND PICK UP PASSENGERS RETURN TO STANGER TAXI RANK ON THE SAME ROUTE.				
12.17	FROM STANGER TAXI RANK TURN INTO BALCOMB STREET TURN LEFT INTO CHIEF ALBERT STREET PASSING STANGER POLICE STATIONTURN RIGHT TO JOIN R102 PASSING NONHLEVU HIGH SCHOOL AT GROUTVILLE DROP OFF AND PICK UP PASSENGER AND TURN RIGHT TO D393 AT GROUTVILLE DROP OFF AND PICK UP PASSENGERS AND RETURN TO STANGER TAXI RANK ON THE SAME ROUTE.				
12.18	FROM STANGER TAXI RANK TURN RIGHT TO BALCOMB STREET AND LEFT TO ALBERT LUTHULI STREET JOIN R102 PROCEED AND TURN RIGHT TO NOKUKHANYA LUTHULI STREET PASS LUTHULI MUSEUM, TURN LEFT AT THE T JUNCTION PASS THE GRAVE YARD AT MELANDA TO DROP OF AND PICK UP PASSENGERS AND RETURN TO STANGER TAXI RANK ON THE SAME ROUTE.				
12.19	FROM STANGER TAXI RANK RIGHT INTO BALCOMB STREET LEFT INTO GLEDMILL ROAD, TURN RIGHT INTO KING SHAKA PROCEED INTO DOESBURG ROAD, LEFT INTO LINDELANI ROAD DROP OFF AND PICK UP PASSENGERS AND RETURN TO STANGER TAXI RANK ON THE SAME ROUTE.				
12.20	FROM STANGER TAXI RANK LEFT ONTO BALCOMB STREET TURN RIGHT INTO GLEDOW MILL ROAD LEFT INTO R102 RIGHT INTO R74 PROCEED TO JOIN N2 NORTH FREEWAY PASS MTHUNZINI TOLL PLAZA, PROCEED UNTIL TURN RIGHT TO JOIN TO JOIN R618 TURN LEFT TO INYATHI ROAD AND TURN RIGHT INTO MTUBATUBA TAXI RANK, DROP OFF AND PICK UP RETURN TO STANGER TAXI RANK ON THE SAME ROUTE.				
12.21	FROM STANGER TAXI RANK LEFT BALCOMB STREET, TURN RIGHT TO GLEDOW MILL ROAD TURN RIGHT TO R102 TURN RIGHT INTO NEW GEELERLAND AND DROP OFF AND PICK UP PASSENGERS AND RETURN TO STANGER TYAXI RANK ON THE SAME ROUTE.				
12.22	FROM STANGER TAXI RANK TURN INTO BALCOMB STREET TURN LEFT INTO CHIEF ALBERT STREET PASSING STANGER POLICE STATION TURN INTO R102 TURN RIGHT INTO CEMETERY ROAD PROCEED TO NKOBONGO TOWNSHIP DROP OFF AND PICK UP PASSENGER AND RETURN TO STQANGER TAXI RANK ON THE SAME route.				
12.23	FROM STANGER TAXI RANK TURN RIGHT TO BALCOMB STREET TURN LEFT INTO CHIEF ALBERT STREET PROCEED STANGER PASSING POLICE STATION JOIN R102 TURN RIGHT AT GLEDOW CROSSING AND TURN RIGHT INTO NTSHAWINI AREA THEN LEFT AT MAGANGA COTTAGE TO DROP AND PICK PASSENGERS AND RETURN TO STANGER TAXI RANK ON THE SAME.				
12.24	FROM STANGER TAXI RANK TURN INTO BALCOMB STREET TURN RIGHT GELDOW MILL ROAD, TURN LEFT INTO R102, TURN LEFT TO DARNALL ROAD, TURN LEFT AND PROCEED NYATHIKAZI PROCEED TO NYATHIKAZI DROP OFF AND PICK UP PASSENGER AND RETURN TO STANGER TAXI RANK ON THE SAME ROUTE				
12.25	FROM STANGER TAXI RANK LEFT TO BALCOMB STREET TURN LEFT TO GLEDOW MILL ROAD, TURN RIGHT TO KING SHAKA ROAD PROCEED ALONG DOESBURG ROAD TURN LEFT TO SANSOSI PICK UP AND DROP OFF PASSENGERS AND RETURN TO STANGER TAXI RANK ON THE SAME ROUTE.				
12.26	FROM STANGER TAXI RANK TURN INTO BALCOMB STREET TURN LEFT INTO CHIEF ALBERT STREET PASSING STANGER POLICE STATION TURN INTO R102 INTO SHAKASKRAAL CBD TURN RIGHT INTO SCHOOL ROAD PROCEED TO NKOBONGO TOWNSHIP DROP OFF AND PICK UP PASSENGER AND RETURN TO STANGER TAXI RANK ON THE SAME ROUTE.				



LGKZNG06-2017-MAY

	KE OF ONLY ALL
12.27	FROM STANGER TAXI RANK TURN LEFT TO BALCOMB STREET TURN LEFT INTO GLEDOW MILL RAOD TURN RIGHT INTO KING SHAKA, TURN LEFT INTO MAHATMA GANDI ROAD TURN RIGHT INTO CATO STREET ALONG SHAKAVILLE, DROP OFF PASSENGER AND PICK UP TURN LEFT TO BAUHINIA RIGHT INTO SHAKAVILLE STREET LEFT TO SCHOOL STREET LEFT TO MDIMA RIGHT TO MAFAVUKE, RIGHT TO NOBAMBA RIGHT TO MFECANE AND DROP OFF AND PICK UP PASSENGERS AND RETURN TO STANGER TAXI RANK ON THE SAME ROUTE.
12.28	FROM STANGER TAXI RANK TURN LEFT TO BALCOMB STREET TURN RIGHT TO GLEDOW MILL ROAD PROCEED AND TURN RIGHT TO JOIN R102 ALONG R102 TURN LEFT SALT ROCK ROAD AND CROSSOVER N2 FREEWAY INTO SHEFIELD BEACH ROAD PROCEED SHEFIELD BEACH ROAD DROP OFF PASSENGERS PASSING CBD TO BP GARAGE TO SHEFIELD BEACH DROP OFF AND PICK UP PASSENGERS AND RETURN TO STANGER TAXI RANK ON THE SAME ROUTE.
12.29	FROM STANGER TAXI RANK TURN INTO BALCOMB STREET TURN LEFT INTO CHIEF ALBERT STREET PASSING STANGER POLICE STATION TURN INTO R102 TURN RIGHT TO ZIHLABATHINI PASSING LLOYD SCHOOL TURN LEFT PROCEED TO SHOMBELA TOWNSHIP DROP OFF AND PICK UP PASSENGER AND RETURN TO STANGER TAXI RANK ON THE SAME ROUTE.
12.30	FROM STANGER TAXI RANK TURN LEFT INTO BALCOMB STREET TURN RIGHT INTO GLEDOW MILL ROAD, TURN LEFT INTO R102 PROCEED, TURN LEFT BDWOOD ROAD PASS BP GARAGE PROCEED HLOMENDLINI TOWNSHIP DROP OF AND PICK UP PASSENGERS AND RETURN TO STANGER TAXI RANK ON THE SAME ROUTE.
12.31	FROM STANGER TAXI RANK TURN INTO BALCOMB STREET TURN LEFT INTO CHIEF ALBERT LUTHULI PROCEED PASSING STANGER POLICE STATION TURN RIGHT R102 PROCEED TUR4 RIGHT TETE TOWNSHIP DROP OFF AND PICK UP PASSENGER AND RETURN TO STANGER TAXI RANK ON THE SAME ROUTE.
12.32	FROM STANGER TAXI RANK TURN LEFT TO BALCOMB STREET TURN RIGHT TO R102, TURN LEFT BEFORE PASSING GROUTVILLE HIGH SCHOOL THEN INTO D226 AT THEMBENI ONE (MJOSTY STOP) TO DROP OFF AND PICK UP PASSENGERS AND RETURN TO STANGER TAXI RANK ON THE SAME ROUTE.
12.33	FROM STANGER TAXI RANK LEFT INTO BALCOMB STREET TURN LEFT INTO CHIEF ALBERT LUTHULI STREET PROCEED PASSING STANGER POLICE STATION TURN RIGHT TO JOIN R102 TURN LEFT TINLEY MANOR ROAD PASS UNDERNEATH THE BRIDGE PROCEED STRAIGHT TO TINLEY MANOR PICK UP AND DROP OFF AND PICK UP PASSENGERS AND RETURN TO STANGER TAXI RANK ON THE SAME ROUTE.

3)



GAZETTE

LGKZNG06-2017-MAY

REGION: ALL

Application Number: APP0084867

Applicant: MH GUMEDE **ID NO.** 7612075363080

Association: STANGER TAXI OWNERS ASSOCIATION

Existing Licence Holder: NOT APPLICABLE

ID NO. NOT APPLICABLE

Type of application: NEW OPERATING LICENCE

Vehicle Type: MINIBUS

11) Region: ILEMBE

Gazette Number: LGKZNG06-2017-MAY 2)

4) **Applicant Address:** P O BOX 3984 KWADUKU7A KWAZULU NATAL 4450

Existing Licence Holder Address: 6)

NOT APPLICABLE

8) **Operating Licence Number: NOTAVAILABLE**

10) 1 X 15 (SEATED) + 0 (STANDING)

12.1 STANGER TO DARNAL.

> FROM STANGER TAXI RANK AT THE CORNER OF CATO STREET AND BALCOMB STREET, TURN LEFT INTO BALCOMB STREET, TURN RIGHT INTO GLEDOWMILL ROAD, TURN LEFT INTO R102 TURN LEFT INTO D 159 CROSS RAILWAY BRIDGE (PICK AND DROP PASSENGERS) PROCEED AND TURN RIGHT, CROSS A BRIDGE TOWARDS HULLET SUGARMILL DROP OFF AND PICK UP PASSENGERS AT THE CORNER OF NALLAH AND SAMARDEE ROAD IN DARNAL

122 STANGER TO MANDEN

> IFROM STANGER TAXI RANK AT THE CORNER OF CATO AND BALCOMB STREET, TURN LEFT INTO BALCOMB STREET, TURN RIGHT INTO GLEDOWMILL ROAD, TURN LEFT TO JOIN R102 PROCEED PASSING NEWGEUDELAND, DARNAL, ZINKWAZI, FORT PEARSON TUGELA, TURN LEFT TO JOIN D 258 PROCEED AND TURN RIGHT INTO P459 PROCEED AND TURN LEFT AT THE SET OF ROBOTS, PROCEED AND TURN LEFT INTO MANDENI TAXI RANK, DROP OFF PASSENGERS AND PICK UP PASSENGERS TO STANGER TAXI RANK USING THE SAME ROUTE.

12.3 STANGER TO PIETERMARITZBURG.

> FROM STANGER TAXI RANK RIGHT AT THE CORNER OF CATO AND BALCOMB STREET, TURN RIGHT INTO BALCOMB STREET, TURN LEFT INTO CATO STREET, TURN RIGHT INTO MAHTMA GHANDI STREET WHICH BECOMES ALBERT LUTHULI STREET, JOIN R74, PASS MAPHUMULO, PASS KRANSKOP AND PROCEED WITH R74 PROCEED AND TURN LEFT INTO R33 PROCEED PASSING SEVEN OAK, PASS NEW HANOVER PROCEED WITH R33 AND TURN LEFT TO BHAMBATHA ROAD WHICH BECOMES DR CHOTA MOTALA ROAD BECOMING CHURCH STREET TURN LEFT TO PIETERMARITZBURG TAXI RANK (DROP OFF AND PICK UP PASSENGERS TO STANGER TAXI RANK USING THE SAME ROUTE)

STANGER TO MANGUZI FROM STANGER TAXI RANK AT THE CORNER OF CATO STREET AND BALCOMB 12.4 STREET, TURN LEFT INTO BALCOMB STREET, TURN RIGHT INTO GLEDOWMILL ROAD, TURN LEFT INTO R102 PASSING MANDINI ,GINGINDLOVU AND TURN LEFT INTO R66, TURN RIGHT INTO R102 TO MTHUNZINI, PASS MTUNZINI , PASS EMPANGENI USING R102 JOIN N2 TO MTUBATUBA PASS HLUHLUWE, PASS MKHUZE, TURN RIGHT INTO P522/1 PASS JOZINI PROCEED AND TURN RIGHT INTO P55/2 PROCEED TO OPHONDWENI AND DROP OFF PASSENGERS PROCEED AND JOIN R22, PROCEED UNTIL MANGUZI THEN TURN RIGHT INTO MANGUZI TAXI RANK(DROP OFF AND PICK UP PASSENGERS AND BACK TO STANGER TAXI RANK)



LGKZNG06-2017-MAY

REGION: ALL

- 12.5 STANGER TO BALLITO BAY FROM STANGER TAXI RANK AT THE CORNER OF CATO AND BALCOMB STREET, TURN LEFT INTO BALCOMB STREET, TURN RIGHT INTO GLEDOWMILL ROAD, TURN RIGHT INTO R102 PASS NTSHAWINI, MELLVILLE, GROUTVILLE START PICKING UP AND DROPPING OFF AT ETETE PROCEED TO SHAKASKRAAL RAILWAY STATION (PICK AND DROP) PROCEED AND TURN LEFT INTO SALT ROCK ROAD CROSS N2 FREEWAY PROCEED PASS SIZANI SCHOOL, PASS SHELL GARAGE, PASS SALT ROCK HOTEL ,JOIN DOLPHIN CRESCENT ROAD ,JOIN OCEAN DRIVE, JOIN DOLPHIN CRESCENT PROCEED AND TURN RIGHT INTO COMPENSATION BEACH BOULEVARD ROAD PROCEED AND TURN INTO TAXI STOP NEXT TO SPAR (DROP OFF AND PICK UP PASSENGERS), RETURN USING COMPENSATION BEACH ROAD , TURN LEFT TO JOIN HAWKINS ROAD, LEFT INTO BALLITO DRIVE PASS CALTEX GARAGE PROCEED TO A TRAFFIC CIRCLE AND TURN LEFT INTO BALLITO BUSINESS PARK (DROP OFF AND PICK UP PASSENGERS) RETURN TO STANGER TAXI RANK USING BALLITO DRIVE TURN LEFT TO JOIN N2 PROCEED TURN LEFT TO JOIN SALT ROCK ROAD, TURN RIGHT TO JOIN R102 PASS UMHLALI POLICE STATION, PASS STANGER POLICE STATION JOIN ALBERT LUTHULI STREET , TURN RIGHT INTO BALCOMB STREET AND TURN LEFT INTO STANGER TAXI RANK (DROP OFF AND PICK UP PASSENGERS).
- 12.6 FROM STANGER TAXI RANK TURN LEFT INTO BELCOMB STREET TURN LEFT TO GLEDOW MILL TURN RIGHT INTO KING SHAKA STREET TURN LEFT INTO R74 PASS STANGER KEARSENEY, DROP OFF PASSENGERS PASS KWANYONGO SPAZA SHOP AT MADUNDUBE AND DROP OF PASSENGERS TURN LEFT TO GLENDALE ROAD PASSING NYASENI STORE TO EMKHAMBINI STOP AT MADUNDUBE, DROP OFF AND PICK UP AT RETURN TO STANGER TAXI RANK ON THE SAME ROUTE.
- 12.7 .STANGER TO BALLITO BAY.

FROM STANGER TAXI RANK AT THE CORNER OF CATO AND BALCOMB STREET, TURN LEFT INTO BALCOMB STREET, TURN RIGHT INTO GLEDOWMILL ROAD, TURN RIGHT INTO R102 PASS NTSHAWINI, MELLVILLE, GROUTVILLE START PICKING UP AND DROPPING OFF AT ETETE PROCEED TO SHAKASKRAAL RAILWAY STATION (PICK AND DROP) PROCEED AND TURN LEFT INTO SALT ROCK ROAD CROSS N2 FREEWAY PROCEED PASS SIZANI SCHOOL, PASS SHELL GARAGE, PASS SALT ROCK HOTEL ,JOIN DOLPHIN CRESCENT ROAD ,JOIN OCEAN DRIVE, JOIN DOLPHIN CRESCENT PROCEED AND TURN RIGHT INTO COMPENSATION BEACH BOULEVARD ROAD PROCEED AND TURN INTO TAXI STOP NEXT TO SPAR (DROP OFF AND PICK UP PASSENGERS), RETURN USING COMPENSATION BEACH ROAD , TURN LEFT TO JOIN HAWKINS ROAD, LEFT INTO BALLITO DRIVE PASS CALTEX GARAGE PROCEED TO A TRAFFIC CIRCLE AND TURN LEFT INTO BALLITO BUSINESS PARK (DROP OFF AND PICK UP PASSENGERS) RETURN TO STANGER TAXI RANK USING BALLITO DRIVE TURN LEFT TO JOIN N2 PROCEED TURN LEFT TO JOIN SALT ROCK ROAD, TURN RIGHT TO JOIN R102 PASS UMHLALI POLICE STATION, PASS STANGER POLICE STATION JOIN ALBERT LUTHULI STREET , TURN RIGHT INTO BALCOMB STREET AND TURN LEFT INTO STANGER TAXI RANK (DROP OFF AND PICK UP PASSENGERS).

- 12.8 FROM STANGER TAXI RANK TURN LEFT INTO BALCOMB STREET, RIGHT INTO GLEDOW MILL ROAD TURN LEFT INTO R102 TURN RIGHT INTO R74 PROCEED TO BLYTHEDALE BEACH TO DROP OFF AND PICK UP PASSENGERS AND RETURN TO STANGER TAXI RANK ON THE SAMEROUTE.
- 12.9 FROM STANGER TAXI RANK, TURN RIGHT INTO GLEDOW MILL ROAD, TURN RIGHT INTO R102
 PROCEED ALONG R102,, TURN LEFT AND PASS GROUTVILLE CLINIC PASS ALDENVILLE PRIMARY
 SCHOOL PASS THE CHARLOTEDALE RAILWAY STATION, TURN LEFT TO CHARLOTEDALE INFORMAL
 SETTELMENT, PICK UP AND DROP PASSENGERS AND RETURN TO STANGER TAXI RANK ON THE SAME
 ROUTE.
- 12.10 FROM STANGER TAXI RANK TURN LEFT TO BALCOMB STREET TURN RIGHT INTO GLEDOW MILL ROAD CROSS R102 THEN PROCEED ALONG GLEDOW MILL ROAD PASSING GLEDOW SUGAR MILL DROP OFF PASSENGERS TO GLEDOW MINI MARKET AND DROP OFF AND PICK UP PASSENGERS PROCEED TO GLEDOW MILL MINI MARKET AND DROP OFF AND PICK UP PASSENGERS AND RETURN TO STANGER TAXI RANK IN THE SAME ROUTE.
- 12.11 FROM STANGER TAXI RANK TURN LEFT TO BALCOMB TURN, RIGHT TO GLEDOW MILL ROAD, LEFT TO R102 TURN RIGHT TO JOIN R74 PROCEED STRAIGHT UNTIL YOU JOIN N2 SOUTH FREEWAY PROCEED AND TURN TO THE FIRST LEFT TURN OFF, TURN RIGHT TO D226 AND CROSS OVER N2 FREEWAY, TURN TO THE FIRST RIGHT PALM LAND PASSING B&B TO ETHEMBENI TWO DROP OFF AND PICK UP PASSENGERS AND RETURN TO STANGER TAXI RANK ON THE SAME ROUTE
- 12.12 FROM STANGER TAXI RANK TURN LEFT TO BALCOMB STREET TURN RIGHT TO GLEDOW MILL TURN LEFT TO R102 NORTH, PROCEED STRAIGHT UNTIL TURN LEFT TO R34 TURN RIGHT TO UNNAMED ROAD AFTER MAXWELL TURN RIGHT TO COMMERCIAL ROAD AND TURN RIGHT INTO EMPANGENI B RANK. DROP OF AND PICK UP PASSENGERS AND RETURN TO STANGER TAXI RANK ON THE SAME ROUTE.



LGKZNG06-2017-MAY

12.13	FROM STANGER TAXI RANK, RIGHT BALCOMBE STREET, TURN LEFT TO CHIEF ALBERT LUTHULI STREET PROCEED PASSING STANGER POLICE STATION, TURN RIGHT TO R102 PROCEED ALONG R102, TURN RIGHT ON COMPENSATION ROAD PROCEED TO DRIEFONTEIN TAXI RANK DROP AND PICK UP PASSENGERS AND RETURN TO STANGER TAXI RANK ON THE SAME ROUTE.
12.14	FROM STANGER TAXI RANK RIGHT INTO BALCOMB STREET LEFT INTO GLEDOMILL ROAD, TURN RIGHT INTO KING SHAKA ROAD PROCEED ALONG DOESBURGH ROAD, TURN LEFT TO P10 PASS SHAKAMBULA PASS EMPUMELELO CLINIC LEFT INTO DORINGKOP DROP AND PICK UP PASSENGERS AND RETURN ON TO STANGER TAXI RANK ON THE SAME ROUTE.
12.15	FROM STANGER TAXI RANK RIGHT TO BALCOMB STREET LEFT TO CHIEF ALBERT STREET PROCEED PASSING STANGER POLICE STATION, TURN RIGHT TO R102 PASSING CRANBROOK ROAD PROCEED ALONG CRANBOOK ROAD AND PASS ZILUNGISELE PRIOMARY SCHOOL AND MGIGIMBE PRIMARY SCHOOL BOTH ON THE LEFT AND AT CRANBROOK PICK AND DROP PASSENGERS AND RETURN TO STANGER TAXI RANK ON THE SAME ROUTE.
12.16	FROM STANGER TAXI RANK TURN LEFT INTO BELCOMB STREET TURN LEFT INTO GLEDOW MILL ROUTE, RIGHT INTO KING SHAKA STREET LEFT INTO R74, PROCEED AND TURN LEFT INTO DURBAN STREET INTO GREYTOWN TAXI RANK DROP OFF AND PICK UP PASSENGERS RETURN TO STANGER TAXI RANK ON THE SAME ROUTE.
12.17	FROM STANGER TAXI RANK TURN INTO BALCOMB STREET TURN LEFT INTO CHIEF ALBERT STREET PASSING STANGER POLICE STATIONTURN RIGHT TO JOIN R102 PASSING NONHLEVU HIGH SCHOOL AT GROUTVILLE DROP OFF AND PICK UP PASSENGER AND TURN RIGHT TO D393 AT GROUTVILLE DROP OFF AND PICK UP PASSENGERS AND RETURN TO STANGER TAXI RANK ON THE SAME ROUTE.
12.18	FROM STANGER TAXI RANK TURN RIGHT TO BALCOMB STREET AND LEFT TO ALBERT LUTHULI STREET JOIN R102 PROCEED AND TURN RIGHT TO NOKUKHANYA LUTHULI STREET PASS LUTHULI MUSEUM, TURN LEFT AT THE T JUNCTION PASS THE GRAVE YARD AT MELANDA TO DROP OF AND PICK UP PASSENGERS AND RETURN TO STANGER TAXI RANK ON THE SAME ROUTE.
12.19	FROM STANGER TAXI RANK RIGHT INTO BALCOMB STREET LEFT INTO GLEDMILL ROAD, TURN RIGHT INTO KING SHAKA PROCEED INTO DOESBURG ROAD, LEFT INTO LINDELANI ROAD DROP OFF AND PICK UP PASSENGERS AND RETURN TO STANGER TAXI RANK ON THE SAME ROUTE.
12.20	FROM STANGER TAXI RANK LEFT ONTO BALCOMB STREET TURN RIGHT INTO GLEDOW MILL ROAD LEFT INTO R102 RIGHT INTO R74 PROCEED TO JOIN N2 NORTH FREEWAY PASS MTHUNZINI TOLL PLAZA, PROCEED UNTIL TURN RIGHT TO JOIN TO JOIN R618 TURN LEFT TO INYATHI ROAD AND TURN RIGHT INTO MTUBATUBA TAXI RANK, DROP OFF AND PICK UP RETURN TO STANGER TAXI RANK ON THE SAME ROUTE.
12.21	FROM STANGER TAXI RANK LEFT BALCOMB STREET, TURN RIGHT TO GLEDOW MILL ROAD TURN RIGHT TO R102 TURN RIGHT INTO NEW GEELERLAND AND DROP OFF AND PICK UP PASSENGERS AND RETURN TO STANGER TYAXI RANK ON THE SAME ROUTE.
12.22	FROM STANGER TAXI RANK TURN INTO BALCOMB STREET TURN LEFT INTO CHIEF ALBERT STREET PASSING STANGER POLICE STATION TURN INTO R102 TURN RIGHT INTO CEMETERY ROAD PROCEED TO NKOBONGO TOWNSHIP DROP OFF AND PICK UP PASSENGER AND RETURN TO STQANGER TAXI RANK ON THE SAME route.
12.23	FROM STANGER TAXI RANK TURN RIGHT TO BALCOMB STREET TURN LEFT INTO CHIEF ALBERT STREET PROCEED STANGER PASSING POLICE STATION JOIN R102 TURN RIGHT AT GLEDOW CROSSING AND TURN RIGHT INTO NTSHAWINI AREA THEN LEFT AT MAGANGA COTTAGE TO DROP AND PICK PASSENGERS AND RETURN TO STANGER TAXI RANK ON THE SAME.
12.24	FROM STANGER TAXI RANK TURN INTO BALCOMB STREET TURN RIGHT GELDOW MILL ROAD, TURN LEFT INTO R102, TURN LEFT TO DARNALL ROAD, TURN LEFT AND PROCEED NYATHIKAZI PROCEED TO NYATHIKAZI DROP OFF AND PICK UP PASSENGER AND RETURN TO STANGER TAXI RANK ON THE SAME ROUTE
12.25	FROM STANGER TAXI RANK LEFT TO BALCOMB STREET TURN LEFT TO GLEDOW MILL ROAD, TURN RIGHT TO KING SHAKA ROAD PROCEED ALONG DOESBURG ROAD TURN LEFT TO SANSOSI PICK UP AND DROP OFF PASSENGERS AND RETURN TO STANGER TAXI RANK ON THE SAME ROUTE.
12.26	FROM STANGER TAXI RANK TURN INTO BALCOMB STREET TURN LEFT INTO CHIEF ALBERT STREET PASSING STANGER POLICE STATION TURN INTO R102 INTO SHAKASKRAAL CBD TURN RIGHT INTO SCHOOL ROAD PROCEED TO NKOBONGO TOWNSHIP DROP OFF AND PICK UP PASSENGER AND RETURN TO STANGER TAXI RANK ON THE SAME ROUTE.



LGKZNG06-2017-MAY

	REGION. ALL
12.27	FROM STANGER TAXI RANK TURN LEFT TO BALCOMB STREET TURN LEFT INTO GLEDOW MILL RAOD TURN RIGHT INTO KING SHAKA, TURN LEFT INTO MAHATMA GANDI ROAD TURN RIGHT INTO CATO STREET ALONG SHAKAVILLE, DROP OFF PASSENGER AND PICK UP TURN LEFT TO BAUHINIA RIGHT INTO SHAKAVILLE STREET LEFT TO SCHOOL STREET LEFT TO MDIMA RIGHT TO MAFAVUKE, RIGHT TO NOBAMBA RIGHT TO MFECANE AND DROP OFF AND PICK UP PASSENGERS AND RETURN TO STANGER TAXI RANK ON THE SAME ROUTE.
12.28	FROM STANGER TAXI RANK TURN LEFT TO BALCOMB STREET TURN RIGHT TO GLEDOW MILL ROAD PROCEED AND TURN RIGHT TO JOIN R102 ALONG R102 TURN LEFT SALT ROCK ROAD AND CROSSOVER N2 FREEWAY INTO SHEFIELD BEACH ROAD PROCEED SHEFIELD BEACH ROAD DROP OFF PASSENGERS PASSING CBD TO BP GARAGE TO SHEFIELD BEACH DROP OFF AND PICK UP PASSENGERS AND RETURN TO STANGER TAXI RANK ON THE SAME ROUTE.
12.29	FROM STANGER TAXI RANK TURN INTO BALCOMB STREET TURN LEFT INTO CHIEF ALBERT STREET PASSING STANGER POLICE STATION TURN INTO R102 TURN RIGHT TO ZIHLABATHINI PASSING LLOYD SCHOOL TURN LEFT PROCEED TO SHOMBELA TOWNSHIP DROP OFF AND PICK UP PASSENGER AND RETURN TO STANGER TAXI RANK ON THE SAME ROUTE.
12.30	FROM STANGER TAXI RANK TURN LEFT INTO BALCOMB STREET TURN RIGHT INTO GLEDOW MILL ROAD, TURN LEFT INTO R102 PROCEED, TURN LEFT BDWOOD ROAD PASS BP GARAGE PROCEED HLOMENDLINI TOWNSHIP DROP OF AND PICK UP PASSENGERS AND RETURN TO STANGER TAXI RANK ON THE SAME ROUTE.
12.31	FROM STANGER TAXI RANK TURN INTO BALCOMB STREET TURN LEFT INTO CHIEF ALBERT LUTHULI PROCEED PASSING STANGER POLICE STATION TURN RIGHT R102 PROCEED TUR4 RIGHT TETE TOWNSHIP DROP OFF AND PICK UP PASSENGER AND RETURN TO STANGER TAXI RANK ON THE SAME ROUTE.
12.32	FROM STANGER TAXI RANK TURN LEFT TO BALCOMB STREET TURN RIGHT TO R102, TURN LEFT BEFORE PASSING GROUTVILLE HIGH SCHOOL THEN INTO D226 AT THEMBENI ONE (MJOSTY STOP) TO DROP OFF AND PICK UP PASSENGERS AND RETURN TO STANGER TAXI RANK ON THE SAME ROUTE.
12.33	FROM STANGER TAXI RANK LEFT INTO BALCOMB STREET TURN LEFT INTO CHIEF ALBERT LUTHULI STREET PROCEED PASSING STANGER POLICE STATION TURN RIGHT TO JOIN R102 TURN LEFT TINLEY MANOR ROAD PASS UNDERNEATH THE BRIDGE PROCEED STRAIGHT TO TINLEY MANOR PICK UP AND DROP OFF AND PICK UP PASSENGERS AND RETURN TO STANGER TAXI RANK ON THE SAME ROUTE.

2)

4)

3)



GAZETTE

LGKZNG06-2017-MAY

REGION: ALL

Gazette Number: LGKZNG06-2017-MAY

1) Application Number: APP0084870

Applicant: MH GUMEDE ID NO. 7612075363080

Association: STANGER TAXI OWNERS ASSOCIATION

5) Existing Licence Holder: NOT APPLICABLE

ID NO. NOT APPLICABLE

4450Existing Licence Holder Address:

NOT APPLICABLE

Applicant Address:

P O BOX 3984

KWADUKUZA KWAZULU NATAL

7) Type of application: NEW OPERATING LICENCE

8) Operating Licence Number: NOTAVAILABLE

10) 1 X 15 (SEATED) + 0 (STANDING)

9) Vehicle Type: MINIBUS

11) Region: ILEMBE

12.1 STANGER TO DARNAL.

FROM STANGER TAXI RANK AT THE CORNER OF CATO STREET AND BALCOMB STREET, TURN LEFT INTO BALCOMB STREET, TURN RIGHT INTO GLEDOWMILL ROAD, TURN LEFT INTO R102 TURN LEFT INTO D 159 CROSS RAILWAY BRIDGE (PICK AND DROP PASSENGERS) PROCEED AND TURN RIGHT, CROSS A BRIDGE TOWARDS HULLET SUGARMILL DROP OFF AND PICK UP PASSENGERS AT THE CORNER OF NALLAH AND SAMARDEE ROAD IN DARNAL.

12.2 STANGER TO MANDEN.

IFROM STANGER TAXI RANK AT THE CORNER OF CATO AND BALCOMB STREET, TURN LEFT INTO BALCOMB STREET, TURN RIGHT INTO GLEDOWMILL ROAD, TURN LEFT TO JOIN R102 PROCEED PASSING NEWGEUDELAND, DARNAL, ZINKWAZI, FORT PEARSON TUGELA, TURN LEFT TO JOIN D 258 PROCEED AND TURN RIGHT INTO P459 PROCEED AND TURN LEFT AT THE SET OF ROBOTS, PROCEED AND TURN LEFT INTO MANDENI TAXI RANK, DROP OFF PASSENGERS AND PICK UP PASSENGERS TO STANGER TAXI RANK USING THE SAME ROUTE.

12.3 .STANGER TO PIETERMARITZBURG.

FROM STANGER TAXI RANK RIGHT AT THE CORNER OF CATO AND BALCOMB STREET, TURN RIGHT INTO BALCOMB STREET, TURN LEFT INTO CATO STREET, TURN RIGHT INTO MAHTMA GHANDI STREET WHICH BECOMES ALBERT LUTHULI STREET, JOIN R74, PASS MAPHUMULO, PASS KRANSKOP AND PROCEED WITH R74 PROCEED AND TURN LEFT INTO R33 PROCEED PASSING SEVEN OAK, PASS NEW HANOVER PROCEED WITH R33 AND TURN LEFT TO BHAMBATHA ROAD WHICH BECOMES DR CHOTA MOTALA ROAD BECOMING CHURCH STREET TURN LEFT TO PIETERMARITZBURG TAXI RANK (DROP OFF AND PICK UP PASSENGERS TO STANGER TAXI RANK USING THE SAME ROUTE).

12.4 STANGER TO MANGUZI FROM STANGER TAXI RANK AT THE CORNER OF CATO STREET AND BALCOMB STREET, TURN LEFT INTO BALCOMB STREET, TURN RIGHT INTO GLEDOWMILL ROAD, TURN LEFT INTO R102 PASSING MANDINI, GINGINDLOVU AND TURN LEFT INTO R66, TURN RIGHT INTO R102 TO MTHUNZINI, PASS MTUNZINI, PASS EMPANGENI USING R102 JOIN N2 TO MTUBATUBA PASS HLUHLUWE, PASS MKHUZE, TURN RIGHT INTO P552/1 PASS JOZINI PROCEED AND TURN RIGHT INTO P55/2 PROCEED TO OPHONDWENI AND DROP OFF PASSENGERS PROCEED AND JOIN R22, PROCEED UNTIL MANGUZI THEN TURN RIGHT INTO MANGUZI TAXI RANK (DROP OFF AND PICK UP PASSENGERS AND BACK TO STANGER TAXI RANK)



LGKZNG06-2017-MAY

REGION: ALL

- 12.5 STANGER TO BALLITO BAY FROM STANGER TAXI RANK AT THE CORNER OF CATO AND BALCOMB STREET, TURN LEFT INTO BALCOMB STREET, TURN RIGHT INTO GLEDOWMILL ROAD, TURN RIGHT INTO R102 PASS NTSHAWINI, MELLVILLE, GROUTVILLE START PICKING UP AND DROPPING OFF AT ETETE PROCEED TO SHAKASKRAAL RAILWAY STATION (PICK AND DROP) PROCEED AND TURN LEFT INTO SALT ROCK ROAD CROSS N2 FREEWAY PROCEED PASS SIZANI SCHOOL, PASS SHELL GARAGE, PASS SALT ROCK HOTEL ,JOIN DOLPHIN CRESCENT ROAD ,JOIN OCEAN DRIVE, JOIN DOLPHIN CRESCENT PROCEED AND TURN RIGHT INTO COMPENSATION BEACH BOULEVARD ROAD PROCEED AND TURN INTO TAXI STOP NEXT TO SPAR (DROP OFF AND PICK UP PASSENGERS), RETURN USING COMPENSATION BEACH ROAD , TURN LEFT TO JOIN HAWKINS ROAD, LEFT INTO BALLITO DRIVE PASS CALTEX GARAGE PROCEED TO A TRAFFIC CIRCLE AND TURN LEFT INTO BALLITO BUSINESS PARK (DROP OFF AND PICK UP PASSENGERS) RETURN TO STANGER TAXI RANK USING BALLITO DRIVE TURN LEFT TO JOIN N2 PROCEED TURN LEFT TO JOIN SALT ROCK ROAD, TURN RIGHT TO JOIN R102 PASS UMHLALI POLICE STATION, PASS STANGER POLICE STATION JOIN ALBERT LUTHULI STREET , TURN RIGHT INTO BALCOMB STREET AND TURN LEFT INTO STANGER TAXI RANK (DROP OFF AND PICK UP PASSENGERS).
- 12.6 FROM STANGER TAXI RANK TURN LEFT INTO BELCOMB STREET TURN LEFT TO GLEDOW MILL TURN RIGHT INTO KING SHAKA STREET TURN LEFT INTO R74 PASS STANGER KEARSENEY, DROP OFF PASSENGERS PASS KWANYONGO SPAZA SHOP AT MADUNDUBE AND DROP OF PASSENGERS TURN LEFT TO GLENDALE ROAD PASSING NYASENI STORE TO EMKHAMBINI STOP AT MADUNDUBE, DROP OFF AND PICK UP AT RETURN TO STANGER TAXI RANK ON THE SAME ROUTE.
- 12.7 .STANGER TO BALLITO BAY.

FROM STANGER TAXI RANK AT THE CORNER OF CATO AND BALCOMB STREET, TURN LEFT INTO BALCOMB STREET, TURN RIGHT INTO GLEDOWMILL ROAD, TURN RIGHT INTO R102 PASS NTSHAWINI, MELLVILLE, GROUTVILLE START PICKING UP AND DROPPING OFF AT ETETE PROCEED TO SHAKASKRAAL RAILWAY STATION (PICK AND DROP) PROCEED AND TURN LEFT INTO SALT ROCK ROAD CROSS N2 FREEWAY PROCEED PASS SIZANI SCHOOL, PASS SHELL GARAGE, PASS SALT ROCK HOTEL ,JOIN DOLPHIN CRESCENT ROAD ,JOIN OCEAN DRIVE, JOIN DOLPHIN CRESCENT PROCEED AND TURN RIGHT INTO COMPENSATION BEACH BOULEVARD ROAD PROCEED AND TURN INTO TAXI STOP NEXT TO SPAR (DROP OFF AND PICK UP PASSENGERS), RETURN USING COMPENSATION BEACH ROAD , TURN LEFT TO JOIN HAWKINS ROAD, LEFT INTO BALLITO DRIVE PASS CALTEX GARAGE PROCEED TO A TRAFFIC CIRCLE AND TURN LEFT INTO BALLITO BUSINESS PARK (DROP OFF AND PICK UP PASSENGERS) RETURN TO STANGER TAXI RANK USING BALLITO DRIVE TURN LEFT TO JOIN N2 PROCEED TURN LEFT TO JOIN SALT ROCK ROAD, TURN RIGHT TO JOIN R102 PASS UMHLALI POLICE STATION, PASS STANGER POLICE STATION JOIN ALBERT LUTHULI STREET , TURN RIGHT INTO BALCOMB STREET AND TURN LEFT INTO STANGER TAXI RANK (DROP OFF AND PICK UP PASSENGERS).

- 12.8 FROM STANGER TAXI RANK TURN LEFT INTO BALCOMB STREET, RIGHT INTO GLEDOW MILL ROAD TURN LEFT INTO R102 TURN RIGHT INTO R74 PROCEED TO BLYTHEDALE BEACH TO DROP OFF AND PICK UP PASSENGERS AND RETURN TO STANGER TAXI RANK ON THE SAMEROUTE.
- 12.9 FROM STANGER TAXI RANK, TURN RIGHT INTO GLEDOW MILL ROAD, TURN RIGHT INTO R102
 PROCEED ALONG R102,, TURN LEFT AND PASS GROUTVILLE CLINIC PASS ALDENVILLE PRIMARY
 SCHOOL PASS THE CHARLOTEDALE RAILWAY STATION, TURN LEFT TO CHARLOTEDALE INFORMAL
 SETTELMENT, PICK UP AND DROP PASSENGERS AND RETURN TO STANGER TAXI RANK ON THE SAME
 ROUTE.
- 12.10 FROM STANGER TAXI RANK RIGHT TO BALCOMB STREET LEFT TO CHIEF ALBERT STREET PROCEED PASSING STANGER POLICE STATION, TURN RIGHT TO R102 PASSING CRANBROOK ROAD PROCEED ALONG CRANBOOK ROAD AND PASS ZILUNGISELE PRIOMARY SCHOOL AND MGIGIMBE PRIMARY SCHOOL BOTH ON THE LEFT AND AT CRANBROOK PICK AND DROP PASSENGERS AND RETURN TO STANGER TAXI RANK ON THE SAME ROUTE.
- 12.11 FROM STANGER TAXI RANK RIGHT INTO BALCOMB STREET LEFT INTO GLEDOMILL ROAD, TURN RIGHT INTO KING SHAKA ROAD PROCEED ALONG DOESBURGH ROAD, TURN LEFT TO P10 PASS SHAKAMBULA PASS EMPUMELELO CLINIC LEFT INTO DORINGKOP DROP AND PICK UP PASSENGERS AND RETURN ON TO STANGER TAXI RANK ON THE SAME ROUTE.
- 12.12 FROM STANGER TAXI RANK, RIGHT BALCOMBE STREET, TURN LEFT TO CHIEF ALBERT LUTHULI STREET PROCEED PASSING STANGER POLICE STATION, TURN RIGHT TO R102 PROCEED ALONG R102, TURN RIGHT ON COMPENSATION ROAD PROCEED TO DRIEFONTEIN TAXI RANK DROP AND PICK UP PASSENGERS AND RETURN TO STANGER TAXI RANK ON THE SAME ROUTE.



LGKZNG06-2017-MAY

12.13	FROM STANGER TAXI RANK TURN LEFT TO BALCOMB STREET TURN RIGHT TO GLEDOW MILL TURN LEFT TO R102 NORTH, PROCEED STRAIGHT UNTIL TURN LEFT TO R34 TURN RIGHT TO UNNAMED ROAD AFTER MAXWELL TURN RIGHT TO COMMERCIAL ROAD AND TURN RIGHT INTO EMPANGENI B RANK. DROP OF AND PICK UP PASSENGERS AND RETURN TO STANGER TAXI RANK ON THE SAME ROUTE.
12.14	FROM STANGER TAXI RANK TURN LEFT TO BALCOMB TURN, RIGHT TO GLEDOW MILL ROAD, LEFT TO R102 TURN RIGHT TO JOIN R74 PROCEED STRAIGHT UNTIL YOU JOIN N2 SOUTH FREEWAY PROCEED AND TURN TO THE FIRST LEFT TURN OFF, TURN RIGHT TO D226 AND CROSS OVER N2 FREEWAY, TURN TO THE FIRST RIGHT PALM LAND PASSING B&B TO ETHEMBENI TWO DROP OFF AND PICK UP PASSENGERS AND RETURN TO STANGER TAXI RANK ON THE SAME ROUTE
12.15	FROM STANGER TAXI RANK TURN LEFT TO BALCOMB STREET TURN RIGHT INTO GLEDOW MILL ROAD CROSS R102 THEN PROCEED ALONG GLEDOW MILL ROAD PASSING GLEDOW SUGAR MILL DROP OFF PASSENGERS TO GLEDOW MINI MARKET AND DROP OFF AND PICK UP PASSENGERS PROCEED TO GLEDOW MILL MINI MARKET AND DROP OFF AND PICK UP PASSENGERS AND RETURN TO STANGER TAXI RANK IN THE SAME ROUTE.
12.16	FROM STANGER TAXI RANK TURN LEFT INTO BELCOMB STREET TURN LEFT INTO GLEDOW MILL ROUTE, RIGHT INTO KING SHAKA STREET LEFT INTO R74, PROCEED AND TURN LEFT INTO DURBAN STREET INTO GREYTOWN TAXI RANK DROP OFF AND PICK UP PASSENGERS RETURN TO STANGER TAXI RANK ON THE SAME ROUTE.
12.17	FROM STANGER TAXI RANK TURN INTO BALCOMB STREET TURN LEFT INTO CHIEF ALBERT STREET PASSING STANGER POLICE STATIONTURN RIGHT TO JOIN R102 PASSING NONHLEVU HIGH SCHOOL AT GROUTVILLE DROP OFF AND PICK UP PASSENGER AND TURN RIGHT TO D393 AT GROUTVILLE DROP OFF AND PICK UP PASSENGERS AND RETURN TO STANGER TAXI RANK ON THE SAME ROUTE.
12.18	FROM STANGER TAXI RANK TURN RIGHT TO BALCOMB STREET AND LEFT TO ALBERT LUTHULI STREET JOIN R102 PROCEED AND TURN RIGHT TO NOKUKHANYA LUTHULI STREET PASS LUTHULI MUSEUM, TURN LEFT AT THE T JUNCTION PASS THE GRAVE YARD AT MELANDA TO DROP OF AND PICK UP PASSENGERS AND RETURN TO STANGER TAXI RANK ON THE SAME ROUTE.
12.19	FROM STANGER TAXI RANK RIGHT INTO BALCOMB STREET LEFT INTO GLEDMILL ROAD, TURN RIGHT INTO KING SHAKA PROCEED INTO DOESBURG ROAD, LEFT INTO LINDELANI ROAD DROP OFF AND PICK UP PASSENGERS AND RETURN TO STANGER TAXI RANK ON THE SAME ROUTE.
12.20	FROM STANGER TAXI RANK LEFT ONTO BALCOMB STREET TURN RIGHT INTO GLEDOW MILL ROAD LEFT INTO R102 RIGHT INTO R74 PROCEED TO JOIN N2 NORTH FREEWAY PASS MTHUNZINI TOLL PLAZA, PROCEED UNTIL TURN RIGHT TO JOIN TO JOIN R618 TURN LEFT TO INYATHI ROAD AND TURN RIGHT INTO MTUBATUBA TAXI RANK, DROP OFF AND PICK UP RETURN TO STANGER TAXI RANK ON THE SAME ROUTE.
12.21	FROM STANGER TAXI RANK LEFT BALCOMB STREET, TURN RIGHT TO GLEDOW MILL ROAD TURN RIGHT TO R102 TURN RIGHT INTO NEW GEELERLAND AND DROP OFF AND PICK UP PASSENGERS AND RETURN TO STANGER TYAXI RANK ON THE SAME ROUTE.
12.22	FROM STANGER TAXI RANK TURN INTO BALCOMB STREET TURN LEFT INTO CHIEF ALBERT STREET PASSING STANGER POLICE STATION TURN INTO R102 TURN RIGHT INTO CEMETERY ROAD PROCEED TO NKOBONGO TOWNSHIP DROP OFF AND PICK UP PASSENGER AND RETURN TO STQANGER TAXI RANK ON THE SAME route.
12.23	FROM STANGER TAXI RANK TURN RIGHT TO BALCOMB STREET TURN LEFT INTO CHIEF ALBERT STREET PROCEED STANGER PASSING POLICE STATION JOIN R102 TURN RIGHT AT GLEDOW CROSSING AND TURN RIGHT INTO NTSHAWINI AREA THEN LEFT AT MAGANGA COTTAGE TO DROP AND PICK PASSENGERS AND RETURN TO STANGER TAXI RANK ON THE SAME.
12.24	FROM STANGER TAXI RANK TURN INTO BALCOMB STREET TURN RIGHT GELDOW MILL ROAD, TURN LEFT INTO R102, TURN LEFT TO DARNALL ROAD, TURN LEFT AND PROCEED NYATHIKAZI PROCEED TO NYATHIKAZI DROP OFF AND PICK UP PASSENGER AND RETURN TO STANGER TAXI RANK ON THE SAME ROUTE
12.25	FROM STANGER TAXI RANK LEFT TO BALCOMB STREET TURN LEFT TO GLEDOW MILL ROAD, TURN RIGHT TO KING SHAKA ROAD PROCEED ALONG DOESBURG ROAD TURN LEFT TO SANSOSI PICK UP AND DROP OFF PASSENGERS AND RETURN TO STANGER TAXI RANK ON THE SAME ROUTE.
12.26	FROM STANGER TAXI RANK TURN INTO BALCOMB STREET TURN LEFT INTO CHIEF ALBERT STREET PASSING STANGER POLICE STATION TURN INTO R102 INTO SHAKASKRAAL CBD TURN RIGHT INTO SCHOOL ROAD PROCEED TO NKOBONGO TOWNSHIP DROP OFF AND PICK UP PASSENGER AND RETURN TO STANGER TAXI RANK ON THE SAME ROUTE.



LGKZNG06-2017-MAY

12.27	FROM STANGER TAXI RANK TURN LEFT TO BALCOMB STREET TURN LEFT INTO GLEDOW MILL RAOD TURN RIGHT INTO KING SHAKA, TURN LEFT INTO MAHATMA GANDI ROAD TURN RIGHT INTO CATO STREET ALONG SHAKAVILLE, DROP OFF PASSENGER AND PICK UP TURN LEFT TO BAUHINIA RIGHT INTO SHAKAVILLE STREET LEFT TO SCHOOL STREET LEFT TO MDIMA RIGHT TO MAFAVUKE, RIGHT TO NOBAMBA RIGHT TO MFECANE AND DROP OFF AND PICK UP PASSENGERS AND RETURN TO STANGER TAXI RANK ON THE SAME ROUTE.
12.28	FROM STANGER TAXI RANK TURN LEFT TO BALCOMB STREET TURN RIGHT TO GLEDOW MILL ROAD PROCEED AND TURN RIGHT TO JOIN R102 ALONG R102 TURN LEFT SALT ROCK ROAD AND CROSSOVER N2 FREEWAY INTO SHEFIELD BEACH ROAD PROCEED SHEFIELD BEACH ROAD DROP OFF PASSENGERS PASSING CBD TO BP GARAGE TO SHEFIELD BEACH DROP OFF AND PICK UP PASSENGERS AND RETURN TO STANGER TAXI RANK ON THE SAME ROUTE.
12.29	FROM STANGER TAXI RANK TURN INTO BALCOMB STREET TURN LEFT INTO CHIEF ALBERT STREET PASSING STANGER POLICE STATION TURN INTO R102 TURN RIGHT TO ZIHLABATHINI PASSING LLOYD SCHOOL TURN LEFT PROCEED TO SHOMBELA TOWNSHIP DROP OFF AND PICK UP PASSENGER AND RETURN TO STANGER TAXI RANK ON THE SAME ROUTE.
12.30	FROM STANGER TAXI RANK TURN LEFT INTO BALCOMB STREET TURN RIGHT INTO GLEDOW MILL ROAD, TURN LEFT INTO R102 PROCEED, TURN LEFT BDWOOD ROAD PASS BP GARAGE PROCEED HLOMENDLINI TOWNSHIP DROP OF AND PICK UP PASSENGERS AND RETURN TO STANGER TAXI RANK ON THE SAME ROUTE.
12.31	FROM STANGER TAXI RANK TURN INTO BALCOMB STREET TURN LEFT INTO CHIEF ALBERT LUTHULI PROCEED PASSING STANGER POLICE STATION TURN RIGHT R102 PROCEED TUR4 RIGHT TETE TOWNSHIP DROP OFF AND PICK UP PASSENGER AND RETURN TO STANGER TAXI RANK ON THE SAME ROUTE.
12.32	FROM STANGER TAXI RANK TURN LEFT TO BALCOMB STREET TURN RIGHT TO R102, TURN LEFT BEFORE PASSING GROUTVILLE HIGH SCHOOL THEN INTO D226 AT THEMBENI ONE (MJOSTY STOP) TO DROP OFF AND PICK UP PASSENGERS AND RETURN TO STANGER TAXI RANK ON THE SAME ROUTE.
12.33	FROM STANGER TAXI RANK LEFT INTO BALCOMB STREET TURN LEFT INTO CHIEF ALBERT LUTHULI STREET PROCEED PASSING STANGER POLICE STATION TURN RIGHT TO JOIN R102 TURN LEFT TINLEY MANOR ROAD PASS UNDERNEATH THE BRIDGE PROCEED STRAIGHT TO TINLEY MANOR PICK UP AND DROP OFF AND PICK UP PASSENGERS AND RETURN TO STANGER TAXI RANK ON THE SAME ROUTE.



LGKZNG06-2017-MAY

REGION: ALL

Application Number: APP0085273

Applicant: BB MKHIZE ID NO. 5711045678080

Association: NYANDEZULU TAXI ASSOCIATION

5) Existing Licence Holder: NOT APPLICABLE **ID NO. NOT APPLICABLE**

Type of application: NEW OPERATING LICENCE

9) Vehicle Type: MINIBUS

Gazette Number: LGKZNG06-2017-MAY 2)

4) **Applicant Address:** NYANDEZULU **WARD 24** PORT SHEPSTONE 4240

Existing Licence Holder Address: 6)

NOT APPLICABLE

8) **Operating Licence Number: NOTAVAILABLE**

10) 1 X 15 (SEATED) + 0 (STANDING)

11) Region: UGU-OGWINI

- 12.1 FROM OHLANGENI (BOUNDARIES), EZIMANGWENI, MAVUNDLA SCHOOL TURN SHELEMBE FLUSNERS FARM, STAND PIPE, MSIKABA A2410, SANGWENI TAXI RANK, BETHANI SPORT GROUND, BUYANI, CROSS ROBOTS P55, FOSI, SHELLY BEACH BUS STOP, TURN RIGHT AND JOIN R620. PICK & PAY UNION MOTORS, ST MIKES DROP OFF R620, UVONGO BUS STOP, DOUGLAS MITCHEL BIRD PARK DROP OFF, FEDERATED TIMBERS, MANABA, LUCKYS LOMAN, MIDAS, INTO MARINE DRIVE, ROAD, INTO R620, TO MARGATE TAXI
- 12.2 FROM SANGWENI TAXI RANK TURN LEFT TO ROAD D1014, MZOTHO PICK UP, ZULU GUMBI, MTOLO PICK UP, NKOSI NDWALANE, IZOTSHA RIVER BOUNDARY TURN AROUND TO P55 TOWARDS, MARGATE DIRECT AND RETURN.
- 12.3 ESIGQOKWENI CRÈCHE. MACHI. TURN RIGHT INTO P55 INYANDEZULU KWANTAKA. BOMELA CHURCH. FAITH MISSION, KWATATA, NQOKO BOTTLE STORE, MDLUNGWANA, SANGWENI, RANK, BETINIA, SPORT GROUND, KLUSNER FARM SETTLEMENT STORE, TURN LEFT IZOTSHA ROBOTS, ZEST, APOSTOLIDEN, MEMEZI, NORWEGIAN CHURCH, KZT JOIN N2 MARBURG AND TURN RIGHT INTO MANDELA DRIVE, BATES, PORT SHEPSTONE TAXI RANK DIRECT AND RETURN.
- 12.4 FROM ESIGQOKWENI CRÈCHE MACHU TURN RIGHT INTO P55 INYANDEZULU KWANTAKA. BOMELA CHURCH, FAITH MISSION, KWATATA, NQOKO BOTTLE STORE, MDLUNGWANA, SANGWENI RANK, BETINA SPORT GROUND, KLUSNER FARM SETTLEMENT STORE, GO THROUGH IZOTSHA ROBOTS. KWAFOSI, SOUTH COAST MALL, JOIN R620. SHELLY BEACH BUS STOP, UNION MOTORS, ST MITCHEL, UVONGO BUS STOP, DOUGLAS MITCHEL, BIRD PARK DROP OFF, FEDERATED TIMBERS, MANABA, LUCKY LOMATI, MIDAS, TURN LEFT AT ROBOT INTO MARINE DRIVE, MARGATE HOTEL, MARGATE SANDS, TURN RIGHT INTO UPLAND ROAD AND TURN RIGHT INTO ERASMUS ROAD, SAPS, AND TURN LEFT INTO R620 TO MARGATE TAXI RANK DIRECT AND RETURN USING THE SAME ROUTE
- 12.5 NYANDEZULU TAXI RANK, MBUTHWENI, SHABENI, THINGWANA RIVER, DAFELENI STORE ROAD A442, MAPHUMULO, NKOMO, DLANGENI ESIKHALENI, NDUMENI FARM TURN OFF DIP TANK, WESELI, BHULUNGA, THAFENI KWAHLONGWA, BHEQU, BRIDGE, INSINGIZI SCHOOL D1055 BACK TO P55 PROCEED TO PORT SHEPSTONE USING PARAGRAPH 01 DIRECT AND RETURN NYANDEZULU P55 PROCEED TO PORT SHEPSTONE TURN RIGHT TO KWAMAMTOLO STORE ROAD A2408, SHIBE TO MASELE, MBELE MKHIZE, MATOTO TURN AROUND PROCEED AND JOIN P55 TO PORT SHEPSTONE TAXI RANK



LGKZNG06-2017-MAY REGION: ALL

12.6 GUGULETHU TO PORTSHEPSTONE.

1. GUGULETHU D916, OKHALWENI, MADLALA, RAILWAY TRACKING, TURN RIGHT TO P55 NORTON FARM. NYANDEZULU RANK, KWANTAKA, BOMELA CHURCH, FAITH CHURCH, KWATATA, NQOKO BOTTLE STORE, MDLUNGWANA, SANGWENI RANK, BETENIA, SPORT GROUND, FLUSNER FARM SETTLEMENT STORE, TURN LEFT IZOTSHA ROBOTS, ZEST, APOSTODEN, MEMEZI, NORWEGIAN CHURCH, KZT, JOIN N2 MARBURG AND TURN RIGHT MANDELA DRIVE GATES, PORT NATAL, TAJ HOTEL, TURN LEFT ROBOTS AND RIGHT INTO PORT SHEPSTONE RANK DIRECT AND RETURN.

(THESE ARE PICKING AND DROPPINGS).

ALTERNATIVE 1.

GUGULETHU D916 OKHALWENI, MADLALA, RAILWAY TRACKING, TURN LEFT ON P55 PADDOCK ROAD, TURN LEFT AT PLANGWENI, MATHANGE, MADLALA, MANSFIELD FARM, LAYNETTE ROAD, D178 MCHUNU STORE, MBUMBAZI, TURN OFF NORTON FARM, NYANDEZULU TAXI RANK, PROCEED WITH PICKUPS AND DROPS ON PARAGRAPH 01 TURN LEFT AT ROBOT T O RIDER STREET TO PORT SHEPSTONE TAXI RANK DIRECT AND RETURN.

ALTERNATIVE 2.

GUGULETHU D916 OKHALWENI SPORT GROUNDS, COMMUNITY HALL ESIKHALENI, MZINDLE, KWA MAFU, NO1. THINGWANA BRIDGE, MADWALENI, MZINDLE, KWA MAFU, NO. 1 THINGWANA BRIDGE, MADWALENI, KWAMAFU NO.2, RAILWAY TRACKING TURN RIGHT P55 USING ROUTE STATE ON PARAGRAPH 02.

ALTERNATIVE 3.

GUGULETHU D916 OKHALWENI, MADLALA, NSANGWINI, MADLALA TURN RIGHT TO P55 NYANDEZULU, KWANTAKA, BOMELA, KWATATA, ASSEMBLIES OF GOD, SANGWENI, BUYANI, CROSS IZOTSHA ROBOTS P55, FOSI, TURN LEFT MYOLA, DRIVE INN, MC DONALD FARM, NASH GARAGE, BOBOYI RIVER, OSLO BEACH 01, OLSO BEACH 02, DAWN VIEW, SHIP WRECK, HOSPITAL, CORNER STREET, MCARTHUR STREET REYNOLD STREET, DENNIS SHEPSTONE STREET, QUARRY ROAD CROSS ROBOT AT NELSON MANDELA DRIVE INTO RIDER STREET INTO PORT SHEPSTONE TAXI RANK DIRECT AND RETURN.

2)

4)

8)



GAZETTE

LGKZNG06-2017-MAY

REGION: ALL

Application Number: APP0085329

Applicant: EM ZONDO **ID NO.** 6711085360085

Association: NYANDEZULU TAXI ASSOCIATION

5) Existing Licence Holder: NOT APPLICABLE

ID NO. NOT APPLICABLE

Existing Licence Holder Address:

Gazette Number: LGKZNG06-2017-MAY

Operating Licence Number: NOTAVAILABLE

NOT APPLICABLE

Applicant Address:

P.O BOX 43 **IZOTSHA**

4240

Type of application: NEW OPERATING LICENCE 7)

Vehicle Type: MINIBUS

11) Region: UGU-OGWINI

1 X 15 (SEATED) + 0 (STANDING)

12 1 GUGULETHU TO PORTSHEPSTONE.

1. GUGULETHU D916, OKHALWENI, MADLALA, RAILWAY TRACKING, TURN RIGHT TO P55 NORTON FARM. NYANDEZULU RANK, KWANTAKA, BOMELA CHURCH, FAITH CHURCH, KWATATA, NQOKO BOTTLE STORE, MDLUNGWANA, SANGWENI RANK, BETENIA, SPORT GROUND, FLUSNER FARM SETTLEMENT STORE, TURN LEFT IZOTSHA ROBOTS, ZEST, APOSTODEN, MEMEZI, NORWEGIAN CHURCH, KZT, JOIN N2 MARBURG AND TURN RIGHT MANDELA DRIVE GATES, PORT NATAL, TAJ HOTEL, TURN LEFT ROBOTS AND RIGHT INTO PORT SHEPSTONE RANK DIRECT AND RETURN.

(THESE ARE PICKING AND DROPPINGS).

ALTERNATIVE 1.

GUGULETHU D916 OKHALWENI, MADLALA, RAILWAY TRACKING, TURN LEFT ON P55 PADDOCK ROAD, TURN LEFT AT PLANGWENI, MATHANGE, MADLALA, MANSFIELD FARM, LAYNETTE ROAD, D178 MCHUNU STORE, MBUMBAZI, TURN OFF NORTON FARM, NYANDEZULU TAXI RANK, PROCEED WITH PICKUPS AND DROPS ON PARAGRAPH 01 TURN LEFT AT ROBOT T O RIDER STREET TO PORT SHEPSTONE TAXI RANK DIRECT AND RETURN.

ALTERNATIVE 2

GUGULETHU D916 OKHALWENI SPORT GROUNDS, COMMUNITY HALL ESIKHALENI, MZINDLE, KWA MAFU, NO1. THINGWANA BRIDGE, MADWALENI, MZINDLE, KWA MAFU, NO. 1 THINGWANA BRIDGE, MADWALENI, KWAMAFU NO.2, RAILWAY TRACKING TURN RIGHT P55 USING ROUTE STATE ON PARAGRAPH 02.

ALTERNATIVE 3.

GUGULETHU D916 OKHALWENI, MADLALA, NSANGWINI, MADLALA TURN RIGHT TO P55 NYANDEZULU, KWANTAKA, BOMELA, KWATATA, ASSEMBLIES OF GOD, SANGWENI, BUYANI, CROSS IZOTSHA ROBOTS P55, FOSI, TURN LEFT MYOLA, DRIVE INN, MC DONALD FARM, NASH GARAGE, BOBOYI RIVER, OSLO BEACH 01, OLSO BEACH 02, DAWN VIEW, SHIP WRECK, HOSPITAL, CORNER STREET, MCARTHUR STREET REYNOLD STREET, DENNIS SHEPSTONE STREET, QUARRY ROAD CROSS ROBOT AT NELSON MANDELA DRIVE INTO RIDER STREET INTO PORT SHEPSTONE TAXI RANK DIRECT AND

- FROM SANGWENI TAXI RANK TURN LEFT TO ROAD D1014. MZOTHO PICK UP, ZULU GUMBI, MTOLO 12.2 PICK UP, NKOSI NDWALANE, IZOTSHA RIVER BOUNDARY TURN AROUND TO P55 TOWARDS, MARGATE DIRECT AND RETURN.
- FROM OHLANGENI (BOUNDARIES), EZIMANGWENI, MAVUNDLA SCHOOL TURN SHELEMBE FLUSNERS 12.3 FARM, STAND PIPE, MSIKABA A2410, SANGWENI TAXI RANK, BETHANI SPORT GROUND, BUYANI, CROSS ROBOTS P55, FOSI, SHELLY BEACH BUS STOP, TURN RIGHT AND JOIN R620. PICK & PAY UNION MOTORS, ST MIKES DROP OFF R620, UVONGO BUS STOP, DOUGLAS MITCHEL BIRD PARK DROP OFF, FEDERATED TIMBERS, MANABA, LUCKYS LOMAN, MIDAS, INTO MARINE DRIVE, ROAD, INTO R620, TO MARGATE TAXI.



LGKZNG06-2017-MAY

12.4	FROM ESIGQOKWENI CRÈCHE MACHU TURN RIGHT INTO P55 INYANDEZULU KWANTAKA, BOMELA CHURCH, FAITH MISSION, KWATATA, NQOKO BOTTLE STORE, MDLUNGWANA, SANGWENI RANK, BETINA SPORT GROUND, KLUSNER FARM SETTLEMENT STORE, GO THROUGH IZOTSHA ROBOTS, KWAFOSI, SOUTH COAST MALL, JOIN R620. SHELLY BEACH BUS STOP, UNION MOTORS, ST MITCHEL, UVONGO BUS STOP, DOUGLAS MITCHEL, BIRD PARK DROP OFF, FEDERATED TIMBERS, MANABA, LUCKY LOMATI, MIDAS, TURN LEFT AT ROBOT INTO MARINE DRIVE, MARGATE HOTEL, MARGATE SANDS, TURN RIGHT INTO UPLAND ROAD AND TURN RIGHT INTO ERASMUS ROAD, SAPS, AND TURN LEFT INTO R620 TO MARGATE TAXI RANK DIRECT AND RETURN USING THE SAME ROUTE.
12.5	NYANDEZULU TAXI RANK, MBUTHWENI, SHABENI, THINGWANA RIVER, DAFELENI STORE ROAD A442, MAPHUMULO, NKOMO, DLANGENI ESIKHALENI, NDUMENI FARM TURN OFF DIP TANK, WESELI, BHULUNGA, THAFENI KWAHLONGWA, BHEQU, BRIDGE, INSINGIZI SCHOOL D1055 BACK TO P55 PROCEED TO PORT SHEPSTONE USING PARAGRAPH 01 DIRECT AND RETURN NYANDEZULU P55 PROCEED TO PORT SHEPSTONE TURN RIGHT TO KWAMAMTOLO STORE ROAD A2408, SHIBE TO MASELE, MBELE MKHIZE, MATOTO TURN AROUND PROCEED AND JOIN P55 TO PORT SHEPSTONE TAXI RANK.
12.6	ESIGQOKWENI CRÈCHE, MACHI, TURN RIGHT INTO P55 INYANDEZULU KWANTAKA, BOMELA CHURCH, FAITH MISSION, KWATATA, NQOKO BOTTLE STORE, MDLUNGWANA, SANGWENI, RANK, BETINIA, SPORT GROUND, KLUSNER FARM SETTLEMENT STORE, TURN LEFT IZOTSHA ROBOTS, ZEST, APOSTOLIDEN, MEMEZI, NORWEGIAN CHURCH, KZT JOIN N2 MARBURG AND TURN RIGHT INTO MANDELA DRIVE, BATES, PORT SHEPSTONE TAXI RANK DIRECT AND RETURN.

2)

4)

8)



GAZETTE

LGKZNG06-2017-MAY

REGION: ALL

Gazette Number: LGKZNG06-2017-MAY

Operating Licence Number: NOTAVAILABLE

1) Application Number: APP0085340

3) Applicant: EM ZONDO ID NO. 6711085360085

Association: NYANDEZULU TAXI ASSOCIATION

5) Existing Licence Holder: NOT APPLICABLE

ID NO. NOT APPLICABLE

6) Existing Licence Holder Address:

NOT APPLICABLE

Applicant Address:

P.O BOX 43 IZOTSHA

4240

7) Type of application: NEW OPERATING LICENCE

9) Vehicle Type: MINIBUS

11) Region: UGU-OGWINI

10) 1 X 15 (SEATED) + 0 (STANDING)

12.1 GUGULETHU TO PORTSHEPSTONE.

1. GUGULETHU D916, OKHALWENI, MADLALA, RAILWAY TRACKING, TURN RIGHT TO P55 NORTON FARM. NYANDEZULU RANK, KWANTAKA, BOMELA CHURCH, FAITH CHURCH, KWATATA, NQOKO BOTTLE STORE, MDLUNGWANA, SANGWENI RANK, BETENIA, SPORT GROUND, FLUSNER FARM SETTLEMENT STORE, TURN LEFT IZOTSHA ROBOTS, ZEST, APOSTODEN, MEMEZI, NORWEGIAN CHURCH, KZT, JOIN N2 MARBURG AND TURN RIGHT MANDELA DRIVE GATES, PORT NATAL, TAJ HOTEL, TURN LEFT ROBOTS AND RIGHT INTO PORT SHEPSTONE RANK DIRECT AND RETURN.

(THESE ARE PICKING AND DROPPINGS).

ALTERNATIVE 1.

GUGULETHU D916 OKHALWENI, MADLALA, RAILWAY TRACKING, TURN LEFT ON P55 PADDOCK ROAD, TURN LEFT AT PLANGWENI, MATHANGE, MADLALA, MANSFIELD FARM, LAYNETTE ROAD, D178 MCHUNU STORE, MBUMBAZI, TURN OFF NORTON FARM, NYANDEZULU TAXI RANK, PROCEED WITH PICKUPS AND DROPS ON PARAGRAPH 01 TURN LEFT AT ROBOT T O RIDER STREET TO PORT SHEPSTONE TAXI RANK DIRECT AND RETURN.

ALTERNATIVE 2.

GUGULETHU D916 OKHALWENI SPORT GROUNDS, COMMUNITY HALL ESIKHALENI, MZINDLE, KWA MAFU, NO1. THINGWANA BRIDGE, MADWALENI, MZINDLE, KWA MAFU, NO. 1 THINGWANA BRIDGE, MADWALENI, KWAMAFU NO.2, RAILWAY TRACKING TURN RIGHT P55 USING ROUTE STATE ON PARAGRAPH 02.

ALTERNATIVE 3.

GUGULETHU D916 OKHALWENI, MADLALA, NSANGWINI, MADLALA TURN RIGHT TO P55 NYANDEZULU, KWANTAKA, BOMELA, KWATATA, ASSEMBLIES OF GOD, SANGWENI, BUYANI, CROSS IZOTSHA ROBOTS P55, FOSI, TURN LEFT MYOLA, DRIVE INN, MC DONALD FARM, NASH GARAGE, BOBOYI RIVER, OSLO BEACH 01, OLSO BEACH 02, DAWN VIEW, SHIP WRECK, HOSPITAL, CORNER STREET, MCARTHUR STREET REYNOLD STREET, DENNIS SHEPSTONE STREET, QUARRY ROAD CROSS ROBOT AT NELSON MANDELA DRIVE INTO RIDER STREET INTO PORT SHEPSTONE TAXI RANK DIRECT AND DETLINN

- 12.2 FROM SANGWENI TAXI RANK TURN LEFT TO ROAD D1014, MZOTHO PICK UP, ZULU GUMBI, MTOLO PICK UP, NKOSI NDWALANE, IZOTSHA RIVER BOUNDARY TURN AROUND TO P55 TOWARDS, MARGATE DIRECT AND RETURN.
- 12.3 NYANDEZULU TAXI RANK, MBUTHWENI, SHABENI, THINGWANA RIVER, DAFELENI STORE ROAD A442, MAPHUMULO, NKOMO, DLANGENI ESIKHALENI, NDUMENI FARM TURN OFF DIP TANK, WESELI, BHULUNGA, THAFENI KWAHLONGWA, BHEQU, BRIDGE, INSINGIZI SCHOOL D1055 BACK TO P55 PROCEED TO PORT SHEPSTONE USING PARAGRAPH 01 DIRECT AND RETURN NYANDEZULU P55 PROCEED TO PORT SHEPSTONE TURN RIGHT TO KWAMAMTOLO STORE ROAD A2408, SHIBE TO MASELE, MBELE MKHIZE, MATOTO TURN AROUND PROCEED AND JOIN P55 TO PORT SHEPSTONE TAXI RANK.



LGKZNG06-2017-MAY

	11-21-1111
12.4	FROM OHLANGENI (BOUNDARIES), EZIMANGWENI, MAVUNDLA SCHOOL TURN SHELEMBE FLUSNERS FARM, STAND PIPE, MSIKABA A2410, SANGWENI TAXI RANK, BETHANI SPORT GROUND, BUYANI, CROSS ROBOTS P55, FOSI, SHELLY BEACH BUS STOP, TURN RIGHT AND JOIN R620. PICK & PAY, UNION MOTORS, ST MIKES DROP OFF R620, UVONGO BUS STOP, DOUGLAS MITCHEL BIRD PARK DROP OFF, FEDERATED TIMBERS, MANABA, LUCKYS LOMAN, MIDAS, INTO MARINE DRIVE, ROAD, INTO R620, TO MARGATE TAXI.
12.5	ESIGQOKWENI CRÈCHE, MACHI, TURN RIGHT INTO P55 INYANDEZULU KWANTAKA, BOMELA CHURCH, FAITH MISSION, KWATATA, NQOKO BOTTLE STORE, MDLUNGWANA, SANGWENI, RANK, BETINIA, SPORT GROUND, KLUSNER FARM SETTLEMENT STORE, TURN LEFT IZOTSHA ROBOTS, ZEST, APOSTOLIDEN, MEMEZI, NORWEGIAN CHURCH, KZT JOIN N2 MARBURG AND TURN RIGHT INTO MANDELA DRIVE, BATES, PORT SHEPSTONE TAXI RANK DIRECT AND RETURN.
12.6	FROM ESIGQOKWENI CRÈCHE MACHU TURN RIGHT INTO P55 INYANDEZULU KWANTAKA, BOMELA CHURCH, FAITH MISSION, KWATATA, NQOKO BOTTLE STORE, MDLUNGWANA, SANGWENI RANK, BETINA SPORT GROUND, KLUSNER FARM SETTLEMENT STORE, GO THROUGH IZOTSHA ROBOTS, KWAFOSI, SOUTH COAST MALL, JOIN R620. SHELLY BEACH BUS STOP, UNION MOTORS, ST MITCHEL, UVONGO BUS STOP, DOUGLAS MITCHEL, BIRD PARK DROP OFF, FEDERATED TIMBERS, MANABA, LUCKY LOMATI, MIDAS, TURN LEFT AT ROBOT INTO MARINE DRIVE, MARGATE HOTEL, MARGATE SANDS, TURN RIGHT INTO UPLAND ROAD AND TURN RIGHT INTO ERASMUS ROAD, SAPS, AND TURN LEFT INTO R620 TO MARGATE TAXI RANK DIRECT AND RETURN USING THE SAME ROUTE.



LGKZNG06-2017-MAY

	Province of KwaZulu-Natal		REGION: ALL			
1)	Application Number: APP0085345		Gazette Number: LGKZNG06-2017-MAY			
3)	Applicant: DM QWABE ID NO. 7406065517080 Association: BEKEZELA TAXI OWNERS ASSOCIATION		Applicant Address: PO BOX 1109 PORT SHEPSTONE 4240			
5)	Existing Licence Holder: NOT APPLICABLE ID NO. NOT APPLICABLE		Existing Licence Holder Address: NOT APPLICABLE			
7)	Type of application: NEW OPERATING LICENCE		Operating Licence Number: NOTAVAILABLE			
9)	Vehicle Type: MINIBUS	10)	1 X 15 (SEATED) + 0 (STANDING)			
11)	Region: UGU-OGWINI					
12.1	FROM APPROVED TAXI RANK IN ST WILLIAM TURN ALONG D923 INTO P68/1. PROCEED ALONG P68/1 I IN PORT SHEPSTONE. OFFLOAD, LOAD AND RETUR	NTO F	P68/2, INTO P3-1, INTO APPROVED TAXI RANK			
12.2	PROM APPROVED TAXI RANK IN ST FAITHS TURN II INTO P3-1, INTO APPROVED TAXI RANK IN PORT SE THE FORWARD ROUTE IN REVERSE.					
12.3	FROM APPROVED TAXI RANK IN ENQANQALA TURI JUNCTION, TURN RIGHT INTO P68/1. PROCEED ALI INTO P3-1 INTO APPROVED TAXI RANK IN PORT SHOTHE FORWARD ROUTE IN REVERSE.	ONG F	P68/1, INTO P68/2. PROCEED ALONG P68/2,			
12.4	FROM APPROVED TAXI RANK IN EMVUZANA INTO A2366 AT THE T-JUNCTION TURN RIGHT INTO D1115 OR INTO D945 AND / OR PROCEED WITH D1115, INTO P68/2. PROCEED ALONG INTO P68/2, INTO P3-1, INTO AN APPROVED TAXI RANK IN PORT SHEPSTONE. OFFLOAD, LOAD AND RETURN ALONG THE FORWARD ROUTE IN REVERSE.					
12.5	FROM APPROVED TAXI RANK IN EMVUZANA INTO A2366 AT THE T-JUNCTION TURN RIGHT INTOD1115 OR INTO D945 AND / OR PROCEED WITH D1115, INTO P68/2, PROCEED ALONG INTO P68/2, INTO P3-1, INTO AN APPROVED TAXI RANK IN PORT SHEPSTONE. OFFLOAD, LOAD AND RETURN ALONG THE FORWARD ROUTE IN REVERSE.					
12.6	PROCEED ALONG A2899 INTO A2900 AND AT THE T	FROM APPROVED TAXI RANK IN NYAMANDE INTO D859, AT THE T-JUNCTION TURN INTO A2899. PROCEED ALONG A2899 INTO A2900 AND AT THE T-JUNCTION TURN RIGHT INTO P68/2, PROCEED ALONG P68/2, INTO P3-1 INTO APPROVED TAX RANK IN PORT SHEPSTONE. OFFLOAD, LOAD AND RETURN ALONG FORWARD ROUTE IN REVERSE.				
12.7	FROM APPROVED TAXI RANK IN ST. FAITHS MISSION TURN RIGHT INTO D925, INTO A2337, INTO A2337, INTO D1054, INTO A2331, INTO P68/2 INTO P3-1 INTO APPROVED TAXI RANK IN PORT SHEPSTONE. OFFLOAD, LOAD AND RETURN ALONG THE FORWARD ROUTE IN REVERSE.					
12.8	FROM APPROVED TAXI RANK IN MAHLOMENYAMA INTO A2384 INTO, P68/2, INTO P3-1, INTO APPROVED TAXI RANK IN PORT SHEPSTONE. OFFLOAD, LOAD AND RETURN ALONG THE FORWARD ROUTE IN REVERSE.					
12.9	APPROVED TAXI RANK IN NQCAZOLO PROCEED ALONG D933 ROAD A2338 ROAD, INTO D923 AT THE T- JUNCTION TURN LEFT INTO P68/1, PROCEED ALONG P68/1 INTO P68/2, INTO P3-1, INTO APPROVED TAXI RANK TAXI RANK IN PORT SHEPSTONE. OFFLOAD, LOAD AND RETURN ALONG FORWARD ROUTE IN REVERSE.					
12.1	THE T-JUNCTION, TURN LEFT INTO P68/1, INTO P68	FROM APPROVED TAX RANK IN EMABHELENI PROCEED ALONG D923, INTO D1115, INTO A2340 AND AT THE T-JUNCTION, TURN LEFT INTO P68/1, INTO P68/2, INTO P3-1, INTO APPROVED TAXI RANK IN PORT SHEPSTONE. OFFLOAD, LOAD AND RETURN ALONG FORWARD ROUTE IN REVERSE.				
12.1	1 .FROM MAWULENI TO PORT SHEPSTONE: FROM AF PROCEED ALONG D859 AND PASS DWESHULU, AT P68/2. PROCEED ALONG P68/2 INTO P3-1, INTO AP OFFLOAD, LOAD AND RETURN ALONG FORWARD F	THE T	-JUNCTION, TURN RIGHT INTO P68/1, INTO ED TAXI RANK IN PORT SHEPSTONE.			



LGKZNG06-2017-MAY

REGION: ALL

12.12 GUBHUZA TO DURBAN.

FROM GUBHUZA ON ROAD D1054 TO ITS JUNCTION WITH D924 BECOMING D923 TO ITS JUNCTION WITH P68/1 BECOMING P68/2 TO ITS JUNCTION WITH N2 (TOLL ROAD) ALONG THE N2 LEFT M4 (CHIEF ALBERT LUTHULI FREEWAY) LEFT TO MOORE ROAD OFF RAMP, ALONG MOORE ROAD RIGHT INTO WARWICK AVENUE, LEFT INTO ETNA LANE AND PROCEED TO THE RANK IN ETNA LANE AND RETURN.

RESTRICTION: RESTRICTED FROM PICKINGUP ON THE INRWARD JOURNEY AFTER RECEIVING THE UMTENTWENI INTERSECTION UNTIL REACHING DURBAN AND RESTRICTEDE FROM SETTING DOWN ON THE OUTWARD JOURNEY AFTER LEAVING DURBAN UNTIL PASSING UMTETWENI INTERSECTION.



LGKZNG06-2017-MAY

	Province of KwaZulu-Na	ılaı	REGION: ALL			
1)	Application Number: APP0085762	2)	Gazette Number: LGKZNG06-2017-MAY			
3)	Applicant: MJ DLAMINI ID NO. 5703036051088 Association: BEKEZELA TAXI OWNER	4) RS ASSOCIATION	Applicant Address: PO BOX 9905 DWESHULA 4240			
5)	Existing Licence Holder: NOT APPLICABLE ID NO. NOT APPLICABLE		Existing Licence Holder Address: NOT APPLICABLE			
7)	Type of application: NEW OPERATING	S LICENCE 8)	Operating Licence Number: NOTAVAILABLE			
9)	Vehicle Type: MINIBUS	10)	1 X 15 (SEATED) + 0 (STANDING)			
11)	Region: UGU-OGWINI					
12.1	ALONG D923 INTO P68/1. PROCES	ED ALONG P68/1 INTO	D D924, AND PROCEED INTO D923. PROCEED P68/2, INTO P3-1, INTO APPROVED TAXI RANK LONG THE FORWARD ROUTE IN REVERSE			
12.2	INTO P3-1, INTO APPROVED TAXI THE FORWARD ROUTE IN REVER	RANK IN PORT SHEPS	P68/1 AND INTO P68/2. PROCEED ALONG P68/2, TONE. OFFLOAD, LOAD AND RETURN ALONG			
12.3	JUNCTION, TURN RIGHT INTO P68	1/1. PROCEED ALONG RANK IN PORT SHEPS	O D921, PROCEED ALONG D921 AND AT THE T-P68/1, INTO P68/2. PROCEED ALONG P68/2, TONE. OFFLOAD, LOAD AND RETURN ALONG			
12.4	OR INTO D945 AND / OR PROCEED	FROM APPROVED TAXI RANK IN EMVUZANA INTO A2366 AT THE T-JUNCTION TURN RIGHT INTO D1115 OR INTO D945 AND / OR PROCEED WITH D1115, INTO P68/2. PROCEED ALONG INTO P68/2, INTO P3-1, INTO AN APPROVED TAXI RANK IN PORT SHEPSTONE. OFFLOAD, LOAD AND RETURN ALONG THE FORWARD ROUTE IN REVERSE.				
12.5	OR INTO D945 AND / OR PROCEED	FROM APPROVED TAXI RANK IN EMVUZANA INTO A2366 AT THE T-JUNCTION TURN RIGHT INTOD1115 OR INTO D945 AND / OR PROCEED WITH D1115, INTO P68/2, PROCEED ALONG INTO P68/2, INTO P3-1, INTO AN APPROVED TAXI RANK IN PORT SHEPSTONE. OFFLOAD, LOAD AND RETURN ALONG THE FORWARD ROUTE IN REVERSE.				
12.6	PROCEED ALONG A2899 INTO A29 ALONG P68/2, INTO P3-1 INTO APF	FROM APPROVED TAXI RANK IN NYAMANDE INTO D859, AT THE T-JUNCTION TURN INTO A2899. PROCEED ALONG A2899 INTO A2900 AND AT THE T-JUNCTION TURN RIGHT INTO P68/2, PROCEED ALONG P68/2, INTO P3-1 INTO APPROVED TAX RANK IN PORT SHEPSTONE. OFFLOAD, LOAD AND RETURN ALONG FORWARD ROUTE IN REVERSE.				
12.7	INTO D1054, INTO A2331, INTO P68	FROM APPROVED TAXI RANK IN ST. FAITHS MISSION TURN RIGHT INTO D925, INTO A2337, INTO A2337, INTO D1054, INTO A2331, INTO P68/2 INTO P3-1 INTO APPROVED TAXI RANK IN PORT SHEPSTONE. OFFLOAD, LOAD AND RETURN ALONG THE FORWARD ROUTE IN REVERSE.				
12.8) A2384 INTO, P68/2, INTO P3-1, INTO APPROVED) RETURN ALONG THE FORWARD ROUTE IN			
12.9	JUNCTION TURN LEFT INTO P68/1 TAXI RANK TAXI RANK IN PORT SI IN REVERSE.	, PROCEED ALONG PE HEPSTONE. OFFLOAD	S D933 ROAD A2338 ROAD, INTO D923 AT THE T- 58/1 INTO P68/2, INTO P3-1, INTO APPROVED D, LOAD AND RETURN ALONG FORWARD ROUTE			
12.1		O P68/1, INTO P68/2, IN	D ALONG D923, INTO D1115, INTO A2340 AND AT NTO P3-1, INTO APPROVED TAXI RANK IN PORT DRWARD ROUTE IN REVERSE.			
12.1	PROCEED ALONG D859 AND PASS	S DWESHULU, AT THE TO P3-1, INTO APPRO	OVED TAXI RANK IN MAWULENI, INTO D859. T-JUNCTION, TURN RIGHT INTO P68/1, INTO VED TAXI RANK IN PORT SHEPSTONE. TE IN REVERSE.			



LGKZNG06-2017-MAY

REGION: ALL

12.12 GUBHUZA TO DURBAN.

FROM GUBHUZA ON ROAD D1054 TO ITS JUNCTION WITH D924 BECOMING D923 TO ITS JUNCTION WITH P68/1 BECOMING P68/2 TO ITS JUNCTION WITH N2 (TOLL ROAD) ALONG THE N2 LEFT M4 (CHIEF ALBERT LUTHULI FREEWAY) LEFT TO MOORE ROAD OFF RAMP, ALONG MOORE ROAD RIGHT INTO WARWICK AVENUE, LEFT INTO ETNA LANE AND PROCEED TO THE RANK IN ETNA LANE AND RETURN.

RESTRICTION: RESTRICTED FROM PICKINGUP ON THE INRWARD JOURNEY AFTER RECEIVING THE UMTENTWENI INTERSECTION UNTIL REACHING DURBAN AND RESTRICTEDE FROM SETTING DOWN ON THE OUTWARD JOURNEY AFTER LEAVING DURBAN UNTIL PASSING UMTETWENI INTERSECTION.



LGKZNG06-2017-MAY

REGION: ALL

1) Application Number: APP0086223

3) Applicant: RS NCWANE ID NO. 7908045391080

Association: VULAMEHLO TAXI OWNERS

ASSOCIATION

5) Existing Licence Holder: NOT APPLICABLE

ID NO. NOT APPLICABLE

7) Type of application: NEW OPERATING LICENCE

9) Vehicle Type: MINIBUS

11) Region: UGU-OGWINI

2) Gazette Number: LGKZNG06-2017-MAY

4) Applicant Address: BOX 413 SCOTTBURGH 4180

6) Existing Licence Holder Address:

NOT APPLICABLE

8) Operating Licence Number: NOTAVAILABLE

10) 1 X 15 (SEATED) + 0 (STANDING)



LGKZNG06-2017-MAY

REGION: ALL

12.1 UMKOMAAS TO DURBAN

FROM THE TAXI RANK IN UMKOMAAS DRIVE ALONG PATTERSON STREET BECOMING HARVEY ROAD TURN LEFT INTO MOODIE STREET THEN CONTINUE AND TURN RIGHT INTO R102 FROM SCOTTBURGH, AND PROCEED STRAIGHT ALONG R102 NORTH PASSING IIFRACOMBE, AND EITHER TURN LEFT INTO P491 WHICH LEADS TO N2 FREEWAY TOWARDS NORTH.

ALTERNATIVELY.

FOR THE PURPOSES OF SETTING DOWN PASSENGERS EN ROUTE CONTINUE ALONG R102. TURN LEFT INTO R603 (KINGSWAY/WINKLESPRUIT) AND RIGHT INTO N2 ON RAMP PROCEED ALONG N2 FREEWAY THEN LEFT INTO SEADOONE ROAD DOONSIDE OFF RAMP AFTER SETTING DOWN PASSENGERS AT A DESIGNATED AREA DRIVE BACK TO N2 FREEWAY NORTHWADS. TURN LEFT INTO ADAMS ROAD OFF RAMP AND LEFT INTO LEWIS DRIVE THEN LEFT AGAIN INTO ADAMS ROAD IN AMANZIMTOTI. TURN RIGHT INTO KINGSWAY R102 AND LEFT INTO ADAMS ROAD AND THEN DRIVE BACK INTO N2 FREEWAY.

ALTERNATIVELY,

TURN LEFT INTO MOSS KOLNIC DRIVE, RIGHT INTO R102 KINGSWAY AND THEN PROCEED ALONG R102 PASSING KINGSWAY HISPITAL. LEFT INTO HEATHER ROAD AND LEFT AGAIN INTO DICKENS ROAD THEN RIGHT INTO N2 FREEWAY NORTHWARDS AND CONTINUED DRIVING ALONG THE FREEWAY. ON ARRIVAL AT PROSPECTON TURN LEFT INTO JOYNER ROAD BECOMING JEFFELS ROAD AND PROCEED ALONG THEN TURN RIGHT INTO WILCOX ROAD M35 AND THEN TURN RIGHT INTO PROSPECTON ROAD THEN LEFT INTO N2 FREEWAY NORTHWARDS AND PROCEED ALONG TOWARDS DURBAN.

AI TERNATIVEI Y

TURN LEFT INTO PROSPECTON ROAD AND RIGHT INTO OLD MAIN ROAD AND RIGHT INTO PRINCE MCWAYIZENI DRIVE. TURN RIGHT INTO M30 THEN JOIN R102 SOUTH COAST ROAD TOWARDS MEREBANK THEN DURBAN.

ALTERNATEVELY,

FROM OLD MAIN ROAD IN ISIPINGO AREA TURN RIGHT INTO RANA ROAD THEN THEN LEFT INTO R102 TOWARDS DURBAN. PROCEED ALONG AND JOIN M4 INKOSI ALBERT LUTHULI AND CONTINUE DRIVING ALONG M4, OR TURN LEFT INTO AN OFF RAMP NEAR CLAIRWOOD HORSE RACE COURSE AND PROCEED ALONG HIMALAYAS ROAD THEN TURN RIGHT INTO R102 SOUTH COAST ROAD THEN CARRY ON ALONG R102 SOUTH COAST ROAD.

ALTERNATIVELY,

TURN RIGHT INTO QUALITY STREET IN JACOBS EITHER TURN LEFT INTO M4 INKOSI ALBERT OR PRECEED ALONG QUALITY STREET THEN TURN LEFT INTO BALFOR ROAD BECOMING JACOBS ROAD THEN RIGHT INTO M4 ON RAMP AND DRIVE ALONG TOWARDS DURBAN. ALONG SOUTH COAST ROAD R102 FITHER

- (A) TURN LEFT INTO M7 / EDWIN SWALES DRIVE THEN RIGHT INTO R102 UMBILO DIRECTION AND PROCEED ALONG R102N BECOMING UMBILO ROAD AND FINALLY TURN RIGHT INTO BEREA AND JOIN WEST STREET..
- (B) PROCEED AND JOIN WISLEY ROAD TOWARDS MAYDON WARF THEN JOIN MYDON ROAD AND TURN LEFT INTO M11 / MOORE ROAD.
- (C)LEFT INTO M7 RIGHT ON M5 TOWARDS UMBILO DIRECTION AGAIN INTO UMBILO ROAD BECOMING THEN DRIVE FORWARD AS STATED IN PARAGRAPH 9A0 ABOVE.



LGKZNG06-2017-MAY

REGION: ALL

12.2 DUDUDU TO DURBAN

FROM DUDUDU TAXI RANK PICK-UP PASSENGERS FROM ALL MAIN SUCH AS D1112 AND OTHER UNMARKED ROADS, THEN DRIVE ALONG ROAD NUMBER P77 BECOMING P77/0 WHICH BECOMES P197/3 TURN RIGHT INTO ROAD NUMBER P78 THEN LEFT INTO N2 FREEWAY TOWARDS NORTH AND DRIVE ALONG AS STATED IN ROUTE1 ABOVE.

ALTERNATIVELY:

ALONG P197/3 TURN RIGHT INTO P188 THEN LEFT INTO N2 FREEWAY NORTH AND PROCEED AS STATED IN ROUTE 1 ABOUVE.

REVERSE ROUTE

FROM NUMBER 68A IN DURBAN DRIVE BACKWARDS AS STATED ABOVE ROUTE 1 THEN ALONG N2 FREEWAY EITHER TURN RIGHT INTO ROAD NUMBER P188 OR TAKE AN OFF RAMP AT UMKOMAAS AND JOIN ROAD NUMBER P78 TOWARDS THE LEFT THEN DRIVE BACK TO THE STARTING POINT USING THE SAME FORWARD ROUTE.

12.3 FROM PICK-UP POINTS IN SETTLEMENTS SUCH AS VISHAVISHA, MOSHANA, CHIBINI TAXI RANK ETC., DRIVE ALONG MARKED AND UNMARKED ROADS SUCH AS D965, D970, D1101, ETC PROCEED ALONG INTO RAD NUMBER P77 THEN DRIVE ALONG AS STATED IN ROUTE 2 ABOVE TO THE DESTINATION POINT.

REVERSE ROUTE:

FROM RANK NUMBER 68A IN DURBAN DRIVE BACKWARDS AS STATED IN THE REVERSE ROUTE2 ABOVE THEN PROCEED BACK TO THE DIFFERENT PICK-UP POINTS MENTIONED TO THE DESTINATION POINTS.

12.4 FROM PICK-UP POINTS IN MARKED AND UNMARKED ROADS SUCH AS D971, D972, TWO STICKS ROAD, ETC. AND PROCEED ALONG ROAD NUMBER P77 AND DRIVE ALONG AS STATED IN ROUTE 2 ABOVE TO THE DESTINATION POINTS.

REVERSE ROUTE:

FROM PICK-UP NUMBER 68A IN DURBAN DRIVE BACKWARDS AS STATED IN THE REVERSE ROUTE 2 ABOVE THEN FOLLOW THE DIRECTION AS GIVEN IN ROUTE 4 BACK TO ALL THE PICK-UP POINTS.

12.5 TSHEKOMBE DUDUDU TO UMZINTO

FROM PICK-UP POINTS IN SETTLEMENTS SUCH AS ESIKEBHENI, QIKO, LEMBE, MANDLAKAPHELI, ETC, THEN TRAVEL ALONG MARKED AND UNMARKED ROADS SUCH AS D1109, D1068, D1069, ETC, PROCEED ALONG ROAD NUMBER P77 AND PICK-UP PASSENGERS AT EMSAHWENI TAXI RANK THEN DRIVE ALONG ROAD NUMBER P77/0 AND JOIN ROAD NUMBER P197/3 WHICH LEADS TO AMANDAWE JUCTION TAXI RANK AT THE CORNER PF P197/3 AND P188 THEN SET DOWN PASSENGERS OF DERPARTING TO UMZINTO. DRIVE ALONG P197 /3 BECOMING MAIN ROAD IN UMZINTO AND TURN RIGHT INTO ROAD NUMBER R16 AND DRIVE BACK USING MAIN ROAD AND THEN RIGHT INTO THE TAXI RANK IN UMZINTO.

REVERSE ROUTE.

FROM UMZINTO TAXI RANK TURN RIGHT INTO MAIN ROAD BECOMING ROAD NUMBER P197 /3 THEN DRIVE BACKWARDS USING THE SAME FORWARD ROUTE.

12.6 VULINDLELA RURAL AREA TO UMKOMAAS

FROM PICK-UP POINTS IN ALL SETTLEMENTS IN VULINDLELA AREA AND TRAVEL ALONG MARKED AND UNMARKED ROADS SUCH AS D963, D152, D736, ETC THEN PROCEED ALONG CROWDER MAIN ROAD AND / OR D1112 TOWARDS DUDUDU PICK-UP PASSENGERS AT TSHENKOMBE AREA AND EMSAHWENI TAXI RANK THEN DRIVE BACKWARDS ALONG THE SAME ROADS. FROM CROWDER MAIN ROAD TURN RIGHT INTO ROAD NUMBER P197 /3 THEN LEFT INTO ROAD NUMBERP78 AND PROCEED STRAIGHT THEN RIGHT INTO ROBINSON STREET AND LEFT INTO BISSET STREET THEN PARK AT A CORNER OF PATTERSON STREET AND BISSET STREET IN UMKOAAS TAXI RANK.

REVERSE ROUTE.

FROM UMKOMAAS TAXI RANK JOIN PATTERSON STREET BECOMING MACLEAN STREET AND THEN PROCEED ALONG JOINING ROAD NUMBER P78 EITHER TURN RIGHT INTO CALENDULA AVENUE THEN PROCEED ALONG ROAD NUMBER P78 AND TURN RIGHT INTO P197/3 THEN JOIN CROWDER MAIN ROAD USING THE SAME FORWARD ROUTE IN REVERSE.



LGKZNG06-2017-MAY

REGION: ALL

12.7 AMANDAWE TO DURBAN

FROM AMANDAWE JUCTION TAXI RANK PROCEED ALONG R102 / P188 TURN LEFT INTO N2 FREEWAY TOWARDS NORTH AND DRIVE ALONG AS STATED ABOVE IN ROUTE 1.

ALTERNATIVELY:

FROM AMANDAWE JUNCTION TAXI RANK PROCEED ALONG ROAD NUMBER P197 / 3 TURN RIGHT INTO ROAD NUMBER P78 THEN LEFT INTO N2 FREEWAY NORTH AND THEN PROCEED AS STATED IN ROUTE

AI TERNATIVEI Y

DROM AMANDAWE JUNCTION TAXI RANK PROCEED ALONG ROAD NUMBER P197/ 3 DRIVE STRAIGHT AND AFTER PASSING SAPPI THEN MAGABHENI AND TURN RIGHT AND JOIN N2 FREEWAY NORTH.

12.8 AMAHLONGWA TO SCOTTBURGH

FORM PICK-UP POINTS IN AMAHLONGWA RURAL AREA ALONG ALL UNMARKED ROADS WHICH LEAD TO THE MAIN ROAD NUMBER P197/3, TURN LEFT INTO ROAD NUMBER P188 BECOMING R102 SCOTTBURGH DIRECTION THEN FOLLOW THR ROUTE AS STATED IN ROUTE 12 ABOVE TO BOTH DESTINATION POINTS

REVERSE ROUTE:

SAME AS THE REVERSE ROUTE IN 12 ABOVE, THEN ALONG ROAD NUMBER P197/ 3 DRIVE BACK TO ALL PICK-UP POINTS USING THE SAME FORWARD ROUTES WHICJ WERE USE IN 12 ABOVE.

12.9 AMANDAWE TO DURBAN

FROM AMANDAWE JUCTION TAXI RANK PROCEED ALONG P188 BECOMING R102 SCOTTSBURGH DIRECTION TURN LEFT INTO R102 UMKOMAAS PROCEED ALONG R102 PASSING IIFRACOMBE THEN DRIVE TO THE DESTINATION POINTS USING THE SAME FORWARD ROUTE IN 1 ABOVE.

ALTERNATIVELY.

FROM AMANDAWE JUCTION TAXI RANK PROCEED ALONG P197/ 3 TURN RIGHT INTO P78 THEN LEFT INTO N2 FREEWAY NORTH AND DRIVE ALONG AS STATED ABOVE IN ROUTE 1 CARRY ON WITH P78 BECOMING MACLEAN STREET THEN TURN RIGHT INTO PATTERSON STREET BECOMING HARVEY STREET, TURN LEFT INTO MOODIE STREET THE RIGHT INTO R102 FROM SCOTTBURGH. AFTER PASSING IIFRACOMBE THEN UMGABABA CONTINUED ALONG AND FOLLOW THE SAME FORWARD ROUTE IN 1 ABOVE.

REVERSE ROUTE FROM RANK NUMBER 68A IN DURBAN FOLLOW THE REVERSE ROUTE AS STATED IN 1 ABOVE THEN ALONG N2 FREEWAY EITHER TAKE AN OFF RAMP AT UMKOMAAS AND JOIN P78 THEN DRIVE BACKWARDS USING THE SAME FORWARD ROUTE IN REVERSE TO THE STARTING POINT OR TURN LEFT INTO R102 SCOTTBURGH THEN RIGHT INTO P188 AND DRIVE BACK TO THE STARTING POINT.

12.10 UMKOMAAS TO UMGABABA.

FROM THE TAXI RANK IN UMKOMAAS DRIVE ALONG PATTERSON STREET BECOMING HARVEY STREET THEN TURN LEFT INTO MOODIE STREET AND RIGHT INTO R102 FROM SCOTTBURGH, CONTINUED ALONG PASSING IIFRACOMBE THEN ARRIVE AT UMGABABA.

REVERSE ROUTE:

FROM A TAXI RANK IN UMGABABA JOIN R102 THEN DRIVE ALONG BACK TO THE STARTING POINT.

12.11 FROM ALL PICK-UP POINTS ALONG ALL MARKED AND UNMARKED ROARDS PROCEED ALONG P197/ 3 TURN BACK AT AMANDAWE JUCTION CORNER OF P197/ 3 AND P188 THEN PROCEED ALONG P197/ 3 UNTIL ARRIVING AT A DESTINATION POINT.

REVERSE ROUTE:

FROM THE TAXI RANK IN UMZINTO DRIVE BACKWARDS THEN PROCEED ALONG TO ALL THE PICK-UP POINTS.

12.12 FROM ALL PICK-UP POINTS ALONG ALL MARKED AND UNMARKED ROADS PROCEED ALONG P197/ 3 THEN FOLLOW THE ROUTE TO THE DESTINATION POINTS.

REVERSE ROUTE

USE THE SAME REVERSE ROUTE THEN PROCEED ALONG TO ALL THE PICK-UP POINTS.



LGKZNG06-2017-MAY

REGION: ALL

12.13 FROM UMZINTO TAXI RANK TURN RIGHT INTO ROAD NUMBER P197/ 3 PASS AMANDAWE JUNCTION AND PROCEED ONTO AMAHLONGWA AREA STILL TRAVELLING ALONG THE SAME ROAD, TURN RIGHT INTO ROAD NUMBER P78. CONTINUE ALONG AND PASS CRAIGIEBURN AND ON ARRIVAL AT UMKOMAAS P78 BECOMES MACLEAN STREET THEN TURN RIGHT INTO ROBINSON STREET AND THEN LEFT INTO BISSET STREET AND PARK IN THE TAXI RANK AT THE CORNER OF PATTERSON STREET AND BISSET STREET.

REVERSE ROUTE:

FROM THE RANK IN UMKOMAAS PROCEED ALONG PATTERSON STREET BECOMING MACLEAN STREET THEN JOIN ROAD NUMBER P78 AND DRIVE BACKWARDS TO THE STARTING POINT USING THE SAME FORWARD ROUTE.

12.14 SCOTTBURGH TO ISIPINGO.

FROM SCOTTBURGH TAXI RANK PROCEED ALONG AIRTH STREET THEN TURN RIGHT INTO R102 FROM PARK RYNE CONTINUE ALONG PASSING UMKOMAAS THEN IIFRACOMBE AND CONTINUED ALONG R102 USING THE SAME FORWARD ROUTE IN 1 OR ALTERNATIVELY, ALONG ON R102 PARK RYNE TURN LEFT INTO R102 SCOTTBURGH BECOMING P188 DRIVE STRAIGHT AND TURN RIGHT INTO ROAD NUMBER P197/ 3 PASSING AMAHLONGWA AREA THEN TURN RIGHT INTO P78 AND LEFT INTO N2 FREEWAY NORTH TOWARDS AMANZIMTOTI THEN FOLLOW THE SAME DIRECTION AS IN ROUTE 1 ABOVE. ALONG N2 FREEWAY TURN LEFT INTO JOYNER ROAD (PROSPECTON WEST) RIGHT INTO WILCOX ROAD M35 LEFT INTO PROSPECTON ROAD AND LEFT AGAIN INTO OLD MAIN ROAD THEN RIGHT INTO ALEXANDER ROAD THEN PROCEED STRAIGHT TO THE TAXI RANK ON THE LEFT HAND SIDE.

REVERSE ROUTE.

FROM ISIPINGO TAXI RANK PROCEED ONTO ALEXANDER AVENUE AND LEFT INTO THOMAS AVENUE THEN RIGHT INTO INWABI ROAD AND TURN LEFT INTO OLD MAIN ROAD AND THEN RIGHT INTO PROCPECTON ROAD AND DRIVE BACK TO THE STARTING POINT USING THE SAME FORWARD ROUTE IN REVERSE.

12.15 AMANDAWE TO SCOTTBURGH FROM AMANDAWE JUCTION TAXI RANK PROCEED ALONG R102/ P188 TURN RIGHT INTO R102 SCOTTBURGH DIRECTION THEN LEFT AIRTH STREET THEN PARK IN THE TAXI RANK IN SCOTTBURGH.

REVERSE ROUTE:

FOR PURPOSE OF SETTING DOWN PASSENGERS WHOSE DESTINATION POINTS IS PARK RYNE, PROCEED ALONG AIRTH STREET TOWARDS SCOTT STREET TRAFFIC CIRCLE THEN DRIVE BACK INTO AIRTH STREET AND DRIVE STRAIGHT THEN TURN LEFT INTO R102 AND FOLLOW THE SAME FORWARS ROUTE IN REVERSE, AS STATED ABOVE IN 12. THE DIRECTION WILL LEAD BACK TO THE STARTING POINT IN AMANDAWE JUNCTION. TO PARK RYNE, PROCEED LEFT ALONG R102 AND DRIVE STRAIGHT INTO PARK RYNE TAXI RANK ON THE LEFT HAND SIDE. AFTER SETTING DOWN PASSENGERS USING THE ROAD R102 TO THE STARTING POINT.



LGKZNG06-2017-MAY

		Province of Kwazulu-Natai		REGION: ALL		
1)	Application I	Number: APP0086714	2)	Gazette Number: LGKZNG06-2017-MAY		
3)	ID NO . 61071	A MTHETHWA 185675086 : MBAZWANA TAXI ASSOCIATION	4)	Applicant Address: P O BOX 207 MBAZWANE 3974		
5)	Existing Lice ID NO. NOT A	ence Holder: NOT APPLICABLE APPLICABLE	6)	Existing Licence Holder Address: NOT APPLICABLE		
7)	Type of appli	ication: NEW OPERATING LICENCE	8)	Operating Licence Number: NOTAVAILABLE		
9)	Vehicle Type	e: MINIBUS	10)	1 X 13 (SEATED) + 0 (STANDING)		
11)	Region: UMK	KHANYAKUDE				
12.1	TURN LEF	BAZWANA TAXI RANK TURN LEFT TO F FT TO M4 ALONG TURN RIGHT TO M17 GER AT YMCA		G N2 DIRECT TO TURN LEFT TO M41 ALONG ROAD TURN LEFT TO R102 DROP THE		
12.2		BAZWANA TAXI RANK TO MSELENI HOS MSELENI HOSPITAL AND RETURN TO T		RN RIGHT TO R22 ALONG TURN RIGHT TO D ROUTE		
12.3		BAZWANA TAXI RANK TO MTUBATUBA N2 AND LEFT TO SOMKHELE ROAD TO		K, TURN LEFT TO R22 ALONG TO R543 TURN IK.		
12.4		FROM MBAZWANA TAXI RANK TO MANGUZI TAXI RANK, TURN RIGHT TO R22 ALONG TO MANGUZI TAXI RANK AND RETURN TO THE SAME ROUTE.				
12.5		FROM MBAZWANA TAXI RANK TO MKHUZE TAXI RANK, TURN RIGHT AND TURN LEFT TO D234 ALONG TO MKHUZE.				
12.6	2. FROM I	2. FROM MBAZWANA TAXI RANK EMPANGENI TAXI RANK.				
	INTO TAN	TURN LEFT INTO R22, THEN LEFT INTO N2 PROCEED ALONG N2, TURN RIGHT INTO R102, THEN LEFT INTO TANNER ROAD AND TURN RIGHT AND ALONG MORRIS ROAD AND TURN LEFT INTO EMPANGENI TAXI RANK.				
12.7		FROM MBAZWANA TAXI RANK TO HLUHLUWE TAXI RANK : TURN LEFT INTO R22 ALONG HLUHLUWE TAXI RANK.				
12.8	FROM ME	FROM MBAZWANA TAXI RANK,TURN LEFT TO AN UNNUMBERED ROADTO SODWANA				
12.9		FROM MBAZWANA TAXI RANK TO POINT WITHIN THE PROVINCE OF KZN ONLY.NO PICKING UP OR SETTIGN DOWN OF PASSENGERS EN ROUTE.				
12.1	0 MBAZWA	ANA TAXI ASSOCIATION TO GP RANK, (GAUTENG			
	R522/58 V HOSPITAI TRICHAR COMMER	FROM MBAZWANA TAXI ASSOCIATION TURN LEFT D447 INTO JOZINI, WE PROCEED STRAIGHT ONTO R522/58 VIA NKONKONI AND TURN RIGHT ONTO N2 NORTH VIA PHONGOLA VIA TSHELEJUBA HOSPITAL, VIA MAHAMBA AND THE END OF N2/START R17 VIA EMELO PROCEED TO R17 BETHAL VIA TRICHARDT VIA KING ROASE VIA LESLEY, VIA SPRINGS VIA BENONI VIA GERMISTON, TAKE COMMERCIAL STREET STRAIGHT AND RIGHT TO WALMARUS STREET AND TURN TO WANDERERS STREET TO THE PARK CITY RANK NO 1 AND RETURN THE SAME WAY.				



LGKZNG06-2017-MAY

REGION: ALL

3) Applicant: EV MTHEMBU ID NO. 7906045835080

Association: MBAZWANA TAXI ASSOCIATION

5) Existing Licence Holder: NOT APPLICABLE

ID NO. NOT APPLICABLE

2) Gazette Number: LGKZNG06-2017-MAY

4) Applicant Address: PO BOX 207 MBAZWANA 3974

6) Existing Licence Holder Address:

NOT APPLICABLE

7) Type of application: NEW OPERATING LICENCE

9) Vehicle Type: MINIBUS

8) Operating Licence Number: NOTAVAILABLE

10) 1 X 15 (SEATED) + 0 (STANDING)

11) Region: UMKHANYAKUDE

- 12.1 FROM MBAZWANA TAXI RANK TURN LEFT TO R22 ALONG N2 DIRECT TO TURN LEFT TO M41 ALONG TURN LEFT TO M4 ALONG TURN RIGHT TO M17 W GRAY ROAD TURN LEFT TO R102 DROP THE PASSENGER AT YMCA
- 12.2 FROM MBAZWANA TAXI RANK TO MSELENI HOSPITAL, TURN RIGHT TO R22 ALONG TURN RIGHT TO D
 1885 TO MSELENI HOSPITAL AND RETURN TO THE SAME ROUTE
- 12.3 FROM MBAZWANA TAXI RANK TO MTUBATUBA TAXI RANK, TURN LEFT TO R22 ALONG TO R543 TURN LEFT TO N2 AND LEFT TO SOMKHELE ROAD TO TAXI RANK.
- 12.4 FROM MBAZWANA TAXI RANK TO MANGUZI TAXI RANK, TURN RIGHT TO R22 ALONG TO MANGUZI TAXI RANK AND RETURN TO THE SAME ROUTE.
- 12.5 FROM MBAZWANA TAXI RANK TO MKHUZE TAXI RANK, TURN RIGHT AND TURN LEFT TO D234 ALONG TO MKHUZE.
- 12.6 2. FROM MBAZWANA TAXI RANK EMPANGENI TAXI RANK.

TURN LEFT INTO R22, THEN LEFT INTO N2 PROCEED ALONG N2, TURN RIGHT INTO R102, THEN LEFT INTO TANNER ROAD AND TURN RIGHT AND ALONG MORRIS ROAD AND TURN LEFT INTO EMPANGENI TAXI RANK.

- 12.7 FROM MBAZWANA TAXI RANK TO HLUHLUWE TAXI RANK : TURN LEFT INTO R22 ALONG HLUHLUWE TAXI RANK.
- 12.8 FROM MBAZWANA TAXI RANK.TURN LEFT TO AN UNNUMBERED ROADTO SODWANA
- 12.9 FROM MBAZWANA TAXI RANK TO POINT WITHIN THE PROVINCE OF KZN ONLY.NO PICKING UP OR SETTIGN DOWN OF PASSENGERS EN ROUTE.
- **12.10** MBAZWANA TAXI ASSOCIATION TO GP RANK, GAUTENG.

FROM MBAZWANA TAXI ASSOCIATION TURN LEFT D447 INTO JOZINI, WE PROCEED STRAIGHT ONTO R522/58 VIA NKONKONI AND TURN RIGHT ONTO N2 NORTH VIA PHONGOLA VIA TSHELEJUBA HOSPITAL, VIA MAHAMBA AND THE END OF N2/START R17 VIA EMELO PROCEED TO R17 BETHAL VIA TRICHARDT VIA KING ROASE VIA LESLEY, VIA SPRINGS VIA BENONI VIA GERMISTON, TAKE COMMERCIAL STREET STRAIGHT AND RIGHT TO WALMARUS STREET AND TURN TO WANDERERS STREET TO THE PARK CITY RANK NO 1 AND RETURN THE SAME WAY.



LGKZNG06-2017-MAY

REGION: ALL

1) Application Number: APP0087090

Applicant: ZC MTSHALI ID NO. 5808265623083

Association: COMPLEX OF LIMEHILL TAXI

ASSOCIATION

2) Gazette Number: LGKZNG06-2017-MAY

4) Applicant Address:
PRIVATE BAG X70175
WASBANK
KWAZULU-NATAL

2920

5) Existing Licence Holder: NOT APPLICABLE

ID NO. NOT APPLICABLE

6) Existing Licence Holder Address: NOT APPLICABLE

7) Type of application: NEW OPERATING LICENCE

9) Vehicle Type: MINIBUS

8) Operating Licence Number: LGKZN0303000562

10) 1 X 13 (SEATED) + 0 (STANDING)

11) Region: UTHUKELA

- 12.1 FROM UITVAL TAXI RANK TURN RIGHT AND TURN LEFT INTO HELPMEKAAR ROAD, INTO MAZANE, TURN RIGHT INTO POMEROY ROAD, TURN LEFT INTO TAXI RANK AND RETURN.
- 12.2 FROM SOMSHOEK INTO NAZARETH, TURN LEFT INTO SPANDIKRON INTO VALLKOP, TURN RIGHT INTO LADYSMITH ROAD, TURN LEFT INTO EKUVUKENI, FROM EKUVUKENI TURN RIGHT INTO HELPMEKAAR ROAD, TURN LEFT INTO WASBANK ROAD, FROM WASBANK LEFT INTO GLENCOE ROAD, TURN LEFT INTO UITHOEK STREET, TURN LEFT INTO RANK, FROM RANK TURN LEFT INTO DUNDEE ROAD, TURN RIGHT INTO KARALLAND STREET, TURN LEFT INTO VICTORIA TURN LEFT INTO DUNDEE RANK AND RETURN.

ALTERNATIVE ROUT

FROM SOMSHOEK INTO NAZARETH INTO VALLKOP, TURN LEFT INTO LADYSMITH ROAD TURN LEFT INTO EKUVUKENI, FROM EKUVUKENI TURN RIGHT HELPMEKAAR ROAD, TURN LEFT WASBANK ROAD FROM WASBANK TURN RIGHT INTO DUNDEE ROAD, INTO VICTORIA, TURN LEFT INTO DUNDEE TAXI RANK.

- 12.3 FROM WASBANK TAXI RANK, TURN LEFT INTO GLENCOE ROAD, TURN LEFT INTO LADYSMITH ROAD, INTO NKUZI, TURN LEFT INTO N11 INTO NEWCASTLE ROAD INTO LYELL STREET, TURN LEFT INTO PLAZA TAXI RANK AND RETURN.
- 12.4 FROM NKUNZI TURN RIGHT INTO WASBANK ROAD, TURN RIGHT INTO WASBANK, FROM WASBANK TURN LEFT INTO GLENCOE ROAD, TURN INTO UITHOEK STREET, TURN LEFT INTO GLENCOE TAXI RANK, INTO DUNDEE ROAD, TURN RIGHT INTO KARALLAND STREET, TURN LEFT INTO VICTORIA STREET, TURN LEFT INTO DUNDEE TAXI RANK AND RETURN.
- 12.5 DOUGLAS TO DUNDEE

.FROM DOUGLAS INTO HLATHI, TURN LEFT INTO UITVAL ROAD, INTO LIMEHILL, INTO THOLENI, TURN LEFT INTO WASBANK ROAD, TURN RIGHT INTO DUNDEE ROAD, INTO VICTORIA STREET, TURN LEFT INTO DUNDEE TAXI RANK AND RETURN.

12.6 UITVAL TO DUNDEE:

. FROM UITVAL TAXI RANK TURN LEFT, TURN RIGHT INTO DIVAL FROM DIVAL TURN LEFT INTO LIMEHILL, INTO THOLENI, TURN LEFT INTO WASBANK ROAD, TURN RIGHT INTO DUNDEE ROAD, INTO VICTORIA STREET, TURN LEFT INTO DUNDEE RANK AND RETURN.
ALTERNATIVE ROUTE

. FROM UITVAL TAXI RANK, TURN RIGHT INTO LADYSMITH ROAD, TURN RIGHT INTO STANFORD ROAD, TURN RIGHT INTO STANFORD ROAD, TURN LEFT INTO THOLENI ROAD, TURN LEFT INTO WASBANK ROAD, TURN RIGHT INTO DUNDEE ROAD INTO VICTORIA STREET, TURN LEFT INTO DUNDEE TAXI RANK AND RETURN.



LGKZNG06-2017-MAY

REGION: ALL

1) Application Number: APP0087518

Applicant: AS SIBIYA ID NO. 7003186015084

Association: MANDINI-SUNDUMBILI AND TUGELA TAXI

O.A

5) Existing Licence Holder: NOT APPLICABLE

ID NO. NOT APPLICABLE

2) Gazette Number: LGKZNG06-2017-MAY

4) Applicant Address: PO BOX 5083 MANDENI, SUNDUMBILI KWA ZULU NATAL 4491

6) Existing Licence Holder Address:

NOT APPLICABLE

7) Type of application: NEW OPERATING LICENCE

ype of application. NEW OF ENATING LIGHTOL

10) 1 X 13 (SEATED) + 0 (STANDING)

Operating Licence Number: NOTAVAILABLE

9) Vehicle Type: MINIBUS

11) Region: ILEMBE

12.1 28. WEMA TO BIZANA.

FROM DURBANS MARKET ROAD TURN INTO M4 SOUTH COAST, PROCEED TO THE N2 SOUTH COAST BOUND FREEWAY. TRAVEL PAST DURBAN AIRPORT, AMANZIMTOTI, UMKOMAAS, SCOTTBURGH, SEZELA, HIBBERDENE AND PORT SHEPSTONE TURN INTO R61. TRAVEL PASS MARGATE AIRPORT, PORT EDWARD, UMTAMVUNA RIVER, MITCHEL BRIDGE, WILD COAST INTERNATIONAL HOLIDAY RESORT, SEA VIEW STORE (DROP PASSENGERS) GUMZANA OFF RAMP (DROP PASSENGERS), LUKHOLO (DROP PASSENGERS), REDOUBT (DROP PASSENGERS), NTLAKWE (DROP PASSENGERS), QOYTYNA (DROP PASSENGERS) AND TURN LEFT/RIGHT INTO BIZANA TAXI RANK AND DROP PASSENGERS VIA NOMLACU AND LUDEKE HALT.

8)

RETURN.

FROM BIZANA TAXI RANK PICK UP PASSENGERS TO DURBANS MARKET ROAD VIA BROOK STREET. TURN INTO R61 TOWARDS PORT EDWARD. PICK UP PASSENGERS TRAVELING TO DURBAN AT THE FOLLOWING POINTS: QOTYANA, NTLAKWE, REDOUBT, LUKHOLO, GUMZANA OFF RAMP, SEA VIEW STORE, WILD COAST SUN AND CROSSS UMTAMVUNAS MITCHEL BRIDGE, TRAVEL PAST THE FOLLOWING PLACES PORT EDWARD, MARGATE, MARGATE AIRPORT AND PORT SHEPSTONE TURN INTO N2 FREEWAY. TRAVEL PAST HIBBERDENE, SEZELA, SCOTTBUGH, UMKOMAAS, AMANZIMTOTI, DURBAN AIRPORT. DRIVE ALONG THE FOLLOWING DROP UP POINTS. TURN INTO JOYNER ROAD (ISIPINGO WEST) AT THE JUNCTION TURN LEFT INTO JEFFELS AND TURN RIGHT INTO WILCOX. AT THE NEXT ROBOT DRIVE PAST INTERSECTION WITH BALTEX AND PROCEED PAST ROBOT INTERSECTION WITH STROUD INTO R102 ISIPINGO RAIL. TURN LEFT INTO OLD MAIN ROAD TO REUNION. DRIVE TO ROBOT M30 UMLAZI AND TURN LEFT FOR ABOUT 100 METRES DROP PASSENGERS. TURN BACK INTO M30 AND PROCEED TO ROBOT NEXT TO GLEBLANDS HOSTELS AND PROCEED ALONG PENDLEBURY TO SWINTON ROAD TAXI RANK (WEMA).

12.2 FROM MANDINI TAXI RANK DRIVE ALONG AS DETAILED IN ROUTE 2 ABOVE THEN AT ISITHEBE TURN LEFT INTO BLUE STREET THEN GO ALONG GREEN STREET THEN DRIVE ALONG ALL THE MAIN STREETS SUCH AS YELLOW STREET, BROWN STREET, ORANGE STREET AND RED STREET.

REVERSE ROUTE.

FROM AGREED UPON PICK-UP POINTS IN ISITHEBE INDUSTRIAL AREA DRIVE ALONG ALL MAIN STREETS BACK TO THE STARTING POINT USING THE SAME FORWARD ROUTE.

12.3 FROM MANDINI TAXI RANK USE THE OUTWARD ROUTES MENTIONED IN ROUTE 2 ABOVE THEN ALONG ROAD NO. 258 TURN LEFT AND PROCEED ALONG N2 FREE WAY. DRIVE ALONG N2 AND AFTER PASSING KWAMSANE TOWNSHIP TURN RIGHT INTO ROAD NO.P237/ R618 PROCEED ALONG THEN TURN LEFT INTO RIVERVIEW ROAD AND THEN RIGHT INTO INYATHI ROAD RIGHT AGAIN INTO INKOSI MTUBATUBA ROAD THEN PROCEED STRAIGHT TO THE TAXI RANK.

FROM MTUBATUBA TAXI RANK DRIVE ALONG INKOSI MTUBATUBA ROAD THE TURN LEFT INTO INYATHI ROAD AND THEN DRIVE BACKWARDS USING THE SAME FORWARD ROUTE.



LGKZNG06-2017-MAY

REGION: ALL

12.4 MANDINI TAXI RANK TO NONGOMA TAXI RANK.

FROM MANDINI TAXI RANK USE THE OUTWARDS ROUTES AS STATED IN ROUTE 2 ABOVE THEN ALONG R66

BECOMING KING DINIZULU HIGHWAY IN ULUNDI WHICH CHANGES BACK TO R66 AFTER PASSING ULUNDI,

THEN IN NONGOMA STILL ALONG THE SAME ROUTE TURN LEFT INTO NONGOMA TAXI RANK.

REVERSE ROUTE.

FROM NONGOMA TAXI RANK TURN RIGHT INTO R66 THEN PROCEED STRAIGHT TO THE STARTING POINT USING THE SAME FORWARD ROUTE.

12.5 MANDINI TAXI RANK TO EMPANGENI TAXI RANK.

FROM MANDINI TAXI RANK EITHER DRIVE ALONG ROAD NO.P459 THEN JOIN ROAD NO.258 TOWARDS R102 NORTHWARDS OR DRIVE ALONG ROAD NO.P459 BECOMING WHITE STREET AT ISITHEBE AND PROCEED ALONG AS DETAILED ABOVE IN ROUTE 2 TOWARDS R102,AT EMPANGENI R102 BECOMES GRANTHAM HIGHWAY THEN TURN RIGHT TOWARDS FOURTH AVENUE CIRCLE THEN LEFT AND DRIVE ALONG TANNER ROAD THEN RIGHT INTO A DRIVE-WAY WHICH LEADS TO EMPANGENI TAXI RANK A AND FINALLY LEFT INTO A LONG DISTANCE TAXI RANK.

REVERSE ROUTE

FROM EMPANGENI TAXI RANK JOIN TANNER ROAD THEN TURN LEFT AND DRIVE INTO FOURTH AVENUE CIRCLE AND PROCEED ALONG R102, USE THE SAME FORWARD ROUTE TO DRIVE BACK TO THE STARTING POINT

- 12.6 FROM MANDINI TAXI RANK TO EMPANGENI TAXI RANK, TURN RIGHT FROM MANDINI ROBOT, TURN LEFT INTO R102 (N2), TURN RIGHT USING TANNER ROAD TO EMPANGENI TAXI RANK DROP OFF AND PICK UP AT THE RANK, BACK TO MANDINI USING THE SAME ROUTE
- 12.7 FROM MANDINI TAXI RANK MAKE USE OF OUTWARD ROUTES AS DETAILED IN ROUTE 1 ABOVE THEN AT AN INTERSECTION OF R102 AND BLYTHEDALE BEACH IN STANGER TURN RIGHT INTO LINK STREET AND RIGHT AGAIN JOINING BALCOMB STREET THEN LEFT INTO STANGER TAXI RANK. RETURN USING THE SAME ROUTE
- 12.8 FROM MANDINI TAXI RANK MAKE USE OF OUTWARDS ROUTES AS DETAILED IN ROUTES 8 & 9 ABOVE, THEN ALONG R102 PROCEED ALONG AS STATED IN ROUTE 14 ABOVE AND ARRIVE AT MKUZE TAXI RANK.
- 12.9 FROM MANDINI TAXI RANK USE THE OUTWARD ROUTES AS STATED IN ROUTE 2 ABOVE THEN ALONG R66/ R34 MELMOTH BECOMING PIET RETIEF STREET TURN RIGHT INTO VICTORIA STREET AND THEN TURN LEFT INTO MELMOTH TAXI RANK.

FROM MELMOTH TAXI RANK TURN RIGHT INTO VICTORIA STREET AND LEFT INTO PIET RETIEF STREET BECOMING R66 PROCEED ALONG BACKWARDS TO THE STARTING POINT USING THE SAME FORWARD ROUTE.

12.10 FROM MANDINI TAXI RANK USE THE OUTWARD ROUTES AS STATED IN ROUTE 2 ABOVE THEN ALONG R66/ R34 BECOMING R66 WHICH CHANGES INTO KING DINIZULU HIGHWAY IN ULUNDI TURN RIGHT INTO PRINCESS MAGOGO STREET THEN LEFT INTO ULUNDI TAXI RANK.

REVERSE ROUTE

FROM ULUNDI TAXI RANK TURN RIGHT INTO PRINCESS MAGOGO STREET THEN LEFT INTO KING DINIZULU

HIGHWAY BECOMING R66 THEN DRIVE BACKWARDS ALONG THE SAME FORWARD ROUTE.



LGKZNG06-2017-MAY

REGION: ALL

12.11 FROM MANDINI TAXI RANK TURN LEFT INTO ROAD NO.P459 BECOMING WHITE STREET AT ISITHEBE WHICH

ALSO CHANGES INTO ROAD NO.P265, PROCEED ALONG AND TURN LEFT AND JOIN R102.TURN LEFT AND

PROCEED ALONG R66, TURN LEFT INTO ROAD NO.P323 BECOMING JOHN ROSS HIGHWAY THEN RIGHT INTO

OSBORNE ROAD AND INTO A ROAD WHICH LEADS TO ESHOWE TAXI RANK.

ALTERNATIVE ROUTE:

FROM MANDINI TAXI RANK TURN RIGHT INTO ROAD NO.459 TURN LEFT INTO ROAD NO. 258 PROCEED STRAIGHT AND TURN LEFT INTO R102 THEN DRIVE ALONG AS STATED ABOVE TO THE FINAL DESTINATION.

ALTERNATIVELY:

DRIVE ALONG ROAD NO.258 AND TURN LEFT INTO N2 FREE WAY THEN LEFT INTO R66 ESHOWE DIRECTION

AND PROCEED ALONG R66 THEN LEFT TURN INTO KANGELA ROAD AND LEFT TURN IN TO MANGOSUTHU

BUTHELEZI DRIVE AND LEFT INTO OSBORNE ROAD THEN RIGHT INTO A ROAD WHICH LEADS TO ESHOWE

TAXI RANK.

REVERSE ROUTE:

FROM ESHOWE TAXI RANK TURN LEFT INTO MAIN ROAD THEN RIGHT INTO JOHN ROSS HIGHWAY BECOMING ROAD NO.P323 AND THEN DRIVE BACKWARDS USING THE SAME FORWARD ROUTE OR FROM JOHN ROSS HIGHWAY PROCEED INTO OSBORNE ROAD, THEN RIGHT INTO MANGOSUTHU BUTHELEZI DRIVE AND RIGHT INTO KANGELA ROAD THEN RIGHT INTO R66 AND DRIVE BACKWARDS USING THE SAME FORWARD ROUTE.

12.12 FROM MANDINI TAXI RANK PROCEED ALONG AN OUTWARD ROAD FROM THE RANK THEN TURN RIGHT INTO ROAD NO.P459, DRIVE ALONG THEN TURN LEFT INTO ROAD NO.258 THEN PROCEED ONTO AN ON RAMP TO R102, TURN LEFT SOUTHWARDS ALONG R102.AT STANGER TURN LEFT INTO BLYTHEDALE BEACH DRIVE ALONG R74 AND THEN JOIN INTO N2 FREEWAY. PROCEED ALONG N2 FREEWAY AND TURN LEFT AT UMHLANGA INTO M41 LEFT INTO M4, THEN PROCEED TOWARDS THE CITY CENTRE ALONG M4 AND TURN RIGHT INTO M17W ARGYLE ROAD THEN LEFT INTO R102 UMGENI ROAD. PROCEED ALONG AND TURN RIGHT INTO LEOPOLD STREET THEN LEFT MARKET ROAD AND THEN JOIN WILLIAMS ROAD. TURN RIGHT INTO SMITH STREET THEN RIGHT INTO WARWICK AVENUE. RIGHT INTO ALICE STREET AND THEN LEFT INTO ALBERT STREET AND PARK ON THE RIGHT INTO THE TEACHER'S CENTRE TAXI RANK.

FROM MANDINI TAXI RANK PROCEED AS STATED ABOVE IN ROUTE 1.ALONG ROAD NO.258 TURN RIGHT INTO N2 FREEWAY DRIVE ALONG AND AT E.B. CLOETE JUNCTION TURN LEFT INTO N3 TOWARDS EAST THEN JOIN OLD DUTCH ROAD BECOMING ALICE STREET THEN RIGHT INTO MARKET ROAD PROCEED ALONG AND DROP OFF PASSENGERS AT BEREA STATION THEN PROCEED ALONG WILLIAMS ROAD AND TURN RIGHT INTO SMIT STREET AND PROCEED AS STATED ABOVE TO THE FINAL DESTINATION.

FROM TEACHER'S CENTRE TAXI RANK EITHER RIGHT INTO UMGENI ROAD TURN RIGHT INTO LEOPOLD STREET AND JOIN CANONGATE ROAD THEN PROCEED STRAIGHT INTO N3 FREEWAY AND DRIVE BACKWARDS USING THE SAME FORWARD ROUTE AS STATED ABOVE OR DRIVE ALONG UMGENI ROAD THEN PROCEED AS STATED IN THE FORWARD ROUTE ABOVE.



LGKZNG06-2017-MAY

REGION: ALL

1) Application Number: APP0087540

3) Applicant: FJ BEUKES ID NO. 4701315044080 Association: NOT AVAILABLE 2) Gazette Number: LGKZNG06-2017-MAY

4) Applicant Address: P O BOX 437 RICHARDS BAY

5) Existing Licence Holder: NOT APPLICABLE

ID NO. NOT APPLICABLE

6) Existing Licence Holder Address:

NOT APPLICABLE

7) Type of application: NEW OPERATING LICENCE

8) Operating Licence Number: NOTAVAILABLE

9) Vehicle Type: MINIBUS

10) 1 X 13 (SEATED) + 0 (STANDING)

11) Region: UTHUNGULU

- 12.1 FROM 41 FISCUS FEN AQUADENE RICHARDS BAY TURN LEFT INTO HIPPO FIG, TURN LEFT INTO DISSOTIS DRIFT, LEFT INTO ACORUS ANCHOR, STOP AT COMMUNITY CENTR TO PICK UP. CONTINUE TO TURN LEFT INTO VIA AMMANNIA, TURN LEFT AT ROBOT INTO MAIN ROAD M231, CONTINUE TO THE 1ST ROBOT, TURN LEFT INTO VIA FIBROSA BRACKENHAM, TURN LEFT INTO FICH TOIL AND STOP AT BRACKENHAM BAY PRIMARY SCHOOL- DROP OFF- CONTINUE- TURN RIGHT INTO GIBBUM GROVE, TURN LEFT INTO VIA FIBROSA, TURN RIGHT INTO VIA DAVALIA AND STOP AT BRACKENHAM PRIMARY SCHOOL- DROP OFF- CONTINUE TO RICHARDS BAY SECONDARY SCHOOL, CONTINUE TO THE ROBOT TURN LEFT INTO THE MAIN ROAD M231, CONTINUE TO THE NEXT ROBOT, TURN LEFT INTO VIA VERBENA, CONTINUE TO WEIGELA, AND TURN RIGHT INTO WEIGELA, CONTINUE AND TURN LEFT INTO VELD & VLEI PRIMARY SCHOOL.- DROP OFF- MAKE A U TURN, TURN RIGHT INTO WEIGELA, CONTINUE TO THE 3 WAY STOP, TURN LEFT INTO VIA VERBENA, CONTINUE TO THE ROBOT, TURN RIGHT INTO THE MAIN ROAD M231, CONTINUE OVER THE 1ST, 2ND, AND AT THE 3RD ROBOT, TURN RIGHT INTO VIA AMMANNIA- AQUADENE- TURN RIGHT INTO ACORUS ANCHOR, CONTINUE TURN RIGHT INTO DISSOTIS DRIFT, TURN RIGHT INTO HIPPO FIG AND STOP AT 41 FISCUS FEN- PLOT 13130.
- 12.2 FROM PLOT 13130- AQUADENE 41 FISCUS FEN RICHARDS BAY TURN LEFT INTO HIPPO FIG- TURN LEFT INTO DISSOTIS DRIFT- LEFT TURN INTO ACORUS ANCOR- STOP AT THE COMMUNITY CENTRE PICK UP, TURN LEFT INTO VIA AMMANNIA, LEFT TURN AT THE ROBOT INTO THE MAIN ROAD M231 CONTINUE OVER THE 1ST, 2ND, 3RD, 4TH, 5TH ROBOT, TURN RIGHT INTO VIA CASSIANDRA, CONTINUE TO THE STOP, TURN LEFT INTO SILIGNA AND STOP AT JOHN ROSS COLLEGE, DROP OFF- CONTINUE TO THE ROBOT CROSS OVER TO THE 3 WAY STOP- TURN RIGHT INTO VIA RICHARDIA, CONTINUE TO THE 3 WAY STOP- TURN LEFT INTO ESSENWOOD WAY, DROP OFF- AT RICHARDIA PRIMERY SCHOOL, MAKE A U TURN AND STOP AT THE 3 WAY STOP, TURN RIGHT INTO VIA RICHARDIA, CONTINUE TO THE 3 WAY STOP, CROSS OVER AND TURN RIGHT INTO WATERBERRY WOOD TO STOP AT ARBORETUM PRIMERY SCHOOL. DROP OFF- CONTINUE TO THE 3 WAY STOP, TURN RIGHT INTO VIA RICHARDIA, CONTINUE TO HOER SCHOOL RICHARDS BAY, DROP OFF- CONTINUE TO 3 WAY STOP- TURN LEFT INTO ESSENWOOD WAY, CONTINUE TO THE ROBOT- TURN LEFT INTO EASTEN CENTRAL ARIA, CONTINUE TO THE ROBOT- TURN RIGHT INTO ALBIZA, CONTINUE TO THE ROBOT- TURN RIGHT INTO MAIN ROAD M231. CONTINUE OVER THE 1ST, 2ND, 3RD, AND AT THE 4TH ROBOT-TURN RIGHT INTO VIA AMMANNIA- AQUADENE, TURN RIGHT INTO ACORUS ANCOR, TURN RIGHT INTO DISSOTIS DRIFT, TURN RIGHT INTO HIPPO FIG AND STOP AT 41 FISCUS FEN AQUADENE RICHARDS BAY PLOT13130.



LGKZNG06-2017-MAY

REGION: ALL

1) Application Number: APP0087749

Applicant: BHP MASIKANE ID NO. 5806225858088

Association: UNITED TAXI ASSOCIATION

4) Applicant Address: 3172 SINKWAZI ROAD IMBALI TOWNSHIP

> PIETERMARITZBURG 3200

2)

5) Existing Licence Holder: NOT APPLICABLE

ID NO. NOT APPLICABLE

6) Existing Licence Holder Address:

NOT APPLICABLE

7) Type of application: NEW OPERATING LICENCE

8) Operating Licence Number: NOTAVAILABLE

Gazette Number: LGKZNG06-2017-MAY

9) Vehicle Type: MINIBUS

10) 1 X 14 (SEATED) + 0 (STANDING)

11) Region: UMGUNGUNDLOVU

12.1 3.CRAMMOND / CLARIDGEINBOUNDFROM (ORIGIN):MPOLWENI - MATSHALINI (KP0091)TO (DESTINATION(): QUEEN STREET TAXI TERMINAL (KPX0030)
ROUTE:A2477,2476,2475,D708,D73,MR6,BHAMBATHA (GREYTOWN),CHURCH,OLD MARKET, (LANGALIBALELE),(LONGMARKET,MSUKWANA (EAST),CALCUTTA.OUTBOUND:FROM (ORIGIN): QUEEN STREET TAXI TERMINAL (KPX0091)TO(DESTINATION) MPOLWENI - MATHALININ (KPX0091) ROUTE:CHUTNEY,CHURCH,BHAMBATHA (GREYTOWN),MR6,D73,D708,4275,4276,2477

12.2 CLAN SYNDICATE - PIETERMARITZBURG INBOUNDFROM (ORIGIN): CLAN SYNDICATE (KPX0049)TO (DESTINATION): QUEEN STREET TAXI TERMINAL (KPX0030)ROUTE: UNNAMED ROAD, P56, P9, UNNAMED ROAD, D239, P9, MR6, BHAMBAHTA (GREYTOWN), D73 CHURCH, OLD MARKET, LANGALIBALELE, (LONGMARKET), MSUKWANA (EAST), CALCUTA. OUTBOUND FROM (ORIGIN): QUEEN STREET TAXI TERMINAL (KP0030) TO (DESTINATION): CLAN SYNDICATE - P526 (KPX0049)ROUTE: CHUTNEY, CHURCH, BHAMBATHA (GREYTOWN), D73MR6, P9, D239, UNNAMED ROAD, P9, P526, UNNAMED ROAD.



LGKZNG06-2017-MAY

REGION: ALL

1) Application Number: APP0087811

Applicant: SJ MHLONGO ID NO. 6103055654087

Association: PATA TAXI ASSOCIATION

2) Gazette Number: LGKZNG06-2017-MAY

4) Applicant Address: 174 LES VAN WYK DRIVE GLENWOOD PIETERMARIZBURG KWA-ZULU NATAL

3201

5) Existing Licence Holder: NOT APPLICABLE

ID NO. NOT APPLICABLE

6) Existing Licence Holder Address:

Operating Licence Number: NOTAVAILABLE

NOT APPLICABLE

7) Type of application: NEW OPERATING LICENCE

9) Vehicle Type: MINIBUS

10) 1 X 13 (SEATED) + 0 (STANDING)

11) Region: UMGUNGUNDLOVU

12.1 MALUKAZI.

INBOUND: FROM PATA TAXI TERMINAL/S1 (KPE0153) TO PIETERMARITZ:BOURKE-SLATTER (KPC0018) ROUTE: POLITIQUE, V680, V686, RETURN V686, V680 (TO BRIDGE), RETURN V680, POLITIQUE, H1, RETURN H1, POLITIQUE, MOUNTPATRIDGE, ROUTE 13, MR7,MOSES MABHIDA (EDENDALE),LANGALIBALELE(LONGMARKET),RETIEF,PIETERMARITZ,SLATTER STREET.

OUTBOUND: FROM PIETERMARITZ:BOURKE-SLATTER(KPC0018) TO PATATAXITERMINAL/S1 (KPE0153) ROUTE: PIETERMARITZ,PINE,MOSES MABHIDA(EDENDALE),MR7,ROUTE13, MOUNT PATRIDGE, POLITIQUE, V680 (TO BRIDGE)RETURN V680, V686, RETURN V686, V680, POLITIQUE, H1,POLITIQUE.

ALTERNATIVE ROUTINGS

OUTBOUND

A.PIETERMARITZ,WEST STREET BUS/TAXI STATION,WEST,LOOP,MOSES MABHIDA(EDENDALE), MR7, ROUTE 13, MOUNT PATRIDGE, POLITIQUE, V680 (TO BRIDGE)RETURN V680, V686, RETURN V686, V680, POLITIQUE, H1, RETURN H1, POLITIQUE

B.PIETERMARITZ,WEST STREET BUS/TAXI STATION,WEST,BURGER,MOSES MABHIDA(EDENDALE), MR7, ROUTE13, MOUNT PATRIDGE, POLITIQUE, V680 (TO BRIDGE)RETURN V680, V686, RETURN V686, JV680, POLITIQUE, H1, RETURN H1, POLITIQUE

V680, POLITIQUE, H1, RETURN H1, POLITIQUE C.PIETERMARITZ, WESTSTREET/TAXISTATION, WEST, PRINCE ALFRED, CAMPSDRIFT, MOSES MABHIDA (EDENDALE), MR7, ROUTE 13, MOUNT PARTRIDGE, POLITIQUE, V680 (TO BRIDGE), RETURNV680, V686, RETURN V686, V680, POLITIQUE, H1 RETURN H1, POLITIQUE.

RESTRICTIONS:

ALONG ROUTE 13, ONLY OFF-LOADING OF PASSENGERS IS PERMITTED. THE LOADING OF PASSENGERS ALONG THIS SECTION OF THE ROUTE IS NOT PERMITTED.

SPECIAL CONDITIONS:

NONE

DISPUTES AGAINST PATA TAXI ASSOCIATION

BY DAMBUZA TAXI ASSOCIATION.



LGKZNG06-2017-MAY

REGION: ALL

12.2 WATERCAN.

INBOUND: FROM PATA TAXI TERMINAUS/S1 (KPE0153) TO PITERMARITZ:BOURKE-SLATTER (KPC0018) ROUTE: POLITIQUE TO AZALEA UNIT S (WATERCAN) –POLITIQUE ROAD (KPE0162).

RFTURN

POLITIQUE, MOUNT PATRIDGE, ROUTE 13, MR7, MOSES MABHIDA (EDENDALE),LANGALIBALELE (LONGMARKET),RETIEF, PIETERMARITZ, SLATTER STREET.

OUTBOUND: FROM PIETERMARITZ, BOURKE-SLATTER (KPC0018) TO PATA TAXI TERMINAL/S1 (KPE0153).

ROUTE: PIETERMARITZ, PINE, MOSES MABHIDA (EDENDALE),MR7, ROUTE 13, MOUNT PATRIDGE,POLITIQUE.

ALTERNATIVE ROUTING:

INBOUND

A:POLITIQUE, S1, Y957, POLITIQUE TO AZALEA UNIT S (WATERCAN)-POLITIQUE ROAD (KPE 0162), RETURN POLITIQUE, MOUNT PATRIDGE, ROUTE 13, MR7, MOSES MABHIDA(EDENDALE), LANGALIBALELE

(LONGMARKET)RETIEF,PIETERMARITZ,SLATTÉR

OUTBOUND

A:PIETERMARITZ,WEST STREET BUS/TAXI STATION,WEST,LOOP,MOSES MABHIDA (EDENDALE)MR7 ROUTE 13,MOUNT PATRIDGE,POLITIQUE

B:PIETERMARITZ,WEST STREET BUS/ TAXI STATION, WEST,BURGER,MOSES

MABHIDA(EDENDALE) ROUTE13, MOUNT PARTRIDGE, POLITIQUE

C:PIETERMARITZ, WEST STREET BUS/TAXI STATION, WEST, PRINCE ALFRED,

CAMPSDRIFT, MOSES MABHIDA (EDENDALE), MR7, ROUTE 13, MOUNT

PATRIDGE, POLITIQUE

RESTRICTIONS:

ALONG ROUTE 13, ONLY OFF-LOADING OF PASSENGERS IS PERMITTED. THE LOADING OF PASSENGERS ALONG THIS SECTION OF THE ROUTE IS NOT PERMITTED.

SPECIAL CONDITIONS:

NONE

DISPUTES AGAINST PATA TAXI ASSOCIATION

NONE.

12.3 FLATS .

INBOUND: FROM PATA TAXI TERMINAL/S1 (KPE0153) TO PIETERMARTZ: BOURKE-SLATTER (KPC0018) ROUTE: POLITIQUE, S1, S18, S108, RETURN S18, S1, POLITIQUE, MOUNT PATRIDGE, ROUTE 13, MR7, MOSES MABHIDA (EDENDALE), LANGALIBALELE (LONGMARKET), RETIEF, PIETERMARITZ, SLATTER STREET.

OUTBOUND: FROM PIETERMARITZ, BOURKE-SLATTER (KPC0018) TO PATA TAXI TERMINAL/S (KPE0153) ROUTE: PIETERMARITZ, PINE, MOSES MABHIDA (EDENDALE) MR7, ROUTE 13, MOUNT PARTRIDGE, POLITIQUE.

ALTERNATIVE ROUTING

OUTBOUND

A: PIETERMARITZ, WEST STREET BUS/TAXISTATION, WEST, LOOP.MOSES MABHIDA (EDENDALE), MR7, ROUTE13, MOUNT PARTRIDGE, POLITIQUE

B:PIETERMARITZ,WEST STREET BUS/TAXI STATION,WEST,BURGER,MOSES MABHIDA(EDENDALE), MR7, ROUTE 13, MOUNT PARTRIDGE,POLITIQUE

C:PIETERMARITZ,WEST STREET BUS/TAXI STATION, WEST, PRINCE ALFRED,CAMPSDRIFT,MOSES MABHIDA (EDENDALE), MR7, ROUTE13, MOUNT PARTRIDGE,POLITIQUE.

RESTRICTION: ALONG ROUTE 13, ONLY OFF-LOADING OF PASSENGERS IS PERMITTED. THE LOADING OF PASSENGERS ALONG THIS SECTION OF THE ROUTE IS NOT PERMITTED.

SPECIAL CONDITIONS

NONE

DISPUTES AGAINST PATA TAXI ASSOCIATION

BY AZALEA TAXI ASSOCIATION.



LGKZNG06-2017-MAY

REGION: ALL

12.4 BONGUDUNGA.

INBOUND: FROM PATA TAXI TERMINUS/S1 (KPE0153) TO PIETERMARITZ: BOURKE-SLATTER (KPC0018) ROLITE

POLITIQUE, S1H2 TO RESERVOIR, RETURN H2, POLITIQUE, MOUNT PATRIDGE, ROUTE 13, MR7, MOSES MABHIDA (EDENDALE) LANGALIBALELE (LONGMARKET), RETIEF, PIETERMARITZ, SLATTER STREET.

OUTBOUND: FROM PIETERMARITZ:BOURKE-SLATTER(KPC0018) TO PATA TAXI TERMINUS/S (KPE0153) ROUTE.

PIETERMARITZ, PINE, MOSES MABHIDA (EDENDALE), MR7, ROUTE 13, MOUNT PATRIDGE, POLITIQUE

ALTERNATIVE ROUTING:

OUTBOUND

A:PITERMARITZ,PINE,MOSES MABHIDA (EDENDALE),MR7,ROUTE13 MOUNT PATRIDGE,POLITIQUE B:PIETERMARITZ,WEST STREETBUS/TAXISTATION,WEST,BURGER,MOSES MABHIDA

(EDENDALE),MR7,ROUTE13,MOUNT PARTRIDGE,POLITIQUE

C:PIETERMÁRITZ,WEST STREET BUS/TAXI STATION,WEST,PRINCE ALFRED, CAMPSDRIFT,MOSES MABHIDA (EDENDALE),MR7,ROUTE 13,MOUNT PARTRIDGE,

POLITIQUE

RESTRICTIONS:

ALONG ROUTE 13, ONLY OFF-LOADING OF PASSENGERS IS PERMITTED. THE LOADING OF PASSENGERS ALONG THIS SECTION OF THE ROUTE IS NOT PERMITTED. SPECIAL CONDITIONS:

NONE

DISPUTES AGAINST PATA TAXI ASSOCIATION

NONE.



LGKZNG06-2017-MAY

REGION: ALL

1) Application Number: APP0087908

3) Applicant: SK CELE ID NO. 7804075768083 Association: NOT AVAILABLE 4) Applicant Address:

E1437 WOODYGLAN MPUMALANGA 3700

5) Existing Licence Holder: NOT APPLICABLE

ID NO. NOT APPLICABLE

6) Existing Licence Holder Address:

NOT APPLICABLE

7) Type of application: NEW OPERATING LICENCE

8) Operating Licence Number: NOTAVAILABLE

Gazette Number: LGKZNG06-2017-MAY

9) Vehicle Type: OTHER

10) 1 X 0 (SEATED)

11) Region: DURBAN WEST

12.1 STARTING TIME IS 06H30

FROM HOUSE E 1477 BUTHELEZI ROAD, PICK-UP AT E1114 AND E 1464. FROM BUTHELEZI ROAD TO MKHIZE MAIN ROAD AND PICK-UP AT E1022, E1056 AND E1089, FROM MKHIZE MAIN ROAD TO SIGWEGWE ROAD TO PICK-UP AT B940 AND B949, FROM SIGWEGWE ROAD TO EMBUTHWENI ROAD TO PICK-UP AT E50, E215 AND E4915, FROM EMBUTHWENI ROAD TO SAGANGA ROAD TO PICK-UP AT D103, FROM SAGANGA ROAD TO MDAYI ROAD TO PICK-UP AT D 1484.

2)

AFTER FINISHING ALL PICK-UPS, I DRIVE USING MEYIWA ROAD, JOIN NDABEZITHA ROAD AND DRIVE STRAIGHT TO VUKUZIPHATHE JP SCHOOL TO DROP-OFF AND PARK THE VEHICLE. AT 14H30 TAKE COMMUTERS BACK HOMESTEAD USING THE SAME ROUTE, THEN DRIVE BACK HOME AND PARK THE VEHICLE AT 16H15.



LGKZNG06-2017-MAY

REGION: ALL

1) Application Number: APP0087933

Applicant: MP BUTHELEZI ID NO. 6808285693081

Association: VRYHEID TAXI ASSOCIATION

5) Existing Licence Holder: E BUTHELEZI

ID NO. 3710145177086

2) Gazette Number: LGKZNG06-2017-MAY

4) Applicant Address: P.O BOX1237 VRYHEID 3100

6) Existing Licence Holder Address:

P O BOX 1548 VRYHEID KWAZULU NATAL

3100

7) Type of application: RENEWAL AND DECEASED

TRANSFER

9) Vehicle Type: MINIBUS TAXI

10) 1 X 9-16 (SEATED) + 0 (STANDING)

Operating Licence Number: LKNKZN015297

11) Region: ZULULAND

12.1 Route 15 - JOHANNESBURG ROUTES

From Railway Station, turn right into Stretch Crescent, to Church Street, into R34 and turn right into N11 into Laingsnek Street, left into Joubert Street, then right again into Pienaar Street, in Volkrust, then continue with R23 past Standerton, passing Greylingstad then right to R51 passing Balfour to join N3 passing Heidelberg turn left to M2 West, turn into Rissik Street, into De Villiers, into Wanderers Street, Taxi Rank in Johannesburg.

Return as per forward journey. TARIFFS: AS PER AGREEMENT

12.2 Route 8 - FROM VRYHEID PLAZA TAXI RANK TO NONGOMA

From Vryheid Plaza Taxi Rank into Stretch Crescent Road, turn left into R66, continue with the same Road, turn right into R618, pass Ngome Police Station then turn right into R66, proceed along R66into Nongoma Taxi Rank and return.

Return Journey: Same as Forward Journey.

12.3 Route 7 - VRYHEID PLAZA TAXI RANK TO NEWCASTLE

From Vryheid Taxi Rank into Church Street,into R33 turn right at Blood River, pass utrcht, then turn left into R23 then turn right and joining Allen Street, proceed into Newcastle Taxi Rank and return.

Return Journey: Same as forward journey.

12.4 Route 6 - FROM VRYHEID PLAZA TAXI RANK TO MAHLABATHINI

From Plaza Taxi Rank into Church Street, into R34 continue with the same Road turn left into R66 and continue with R66, then turn right into Mahlabathini then proceed to Mashona Taxi Rank and return.

Return Journey: Same as forward journey.

12.5 Route 5 - FROM VRYHEID PLAZA TO EMPANGENI

From Vryheid Plaza Taxi Rank in Vryheid into Stretch Crescent, turn left into East Street into R34 and continue with the same road, pass Melmoth turn left to Nkwalini, continue the same Road and turn right into Empangeni Taxi Rank and return

Return Journey: Same as forward journey.

12.6 Route 4 - FROM VRYHEID PLAZA TO DURBAN

From Vryheid Plaza Taxi Rank left into East Street into R34 and continue along R34, pass Melmoth joining R66, pass Eshowe, pass Gingindlovu till join N2 proceed along N2, pass Ballito then Continue along the coast then turn left into Umgeni Road and turn right into Leopard Street then join Berea Road, continue into New Market turn into Old Fort Road then turn left into Umgeni Road again into New Durban Station Taxi Rank and return.

Return Journey: Same as Forward journey

12.7 Route 3 - FROM VRYHEID PLAZA TO PONGOLA

From Vryheid Plaza Taxi Rank into Stretch Crescent, turn left into R69, continue along R69, pass Louwsburg, continue along R69 then turn left in N2 and proceed until reaching Pongola Taxi Rank, and return.

Return Journey: Same as Forward.



LGKZNG06-2017-MAY

REGION: ALL

12.8 Route 2 - FROM VRYHEID PLAZA TO PAULPIETTERSBURG

From Vryheid Plaza Taxi Rank into Stretch Crescent Road, turn left into R69, turn left into P34/4, continue with the same road and turn right into Paulpiettersburg Taxi Rank and return.

From Vryheid Plaza Taxi Rank, into Church Street, turn right into Emmet Street, join R33, continue with the same road and turn right into Paulpiettersburg Taxi Rank and return.

Return Journey: Same as Forward Journey.

12.9 Route 1 - FROM VRYHEID PLAZA TAXI RANK TO DUNDEE

From Vryheid Plaza Taxi Rank, turn right into Church Street, continue along Church Street, join R34 becoming R33, into and along R33, turn right into Dundee Taxi Rank and return.

Return Journey: Same as Forward Journey.

12.10 Route 12 - FROM VRYHEID PLAZA TAXI RANK TO MSAHWENI TAXI RANK

From Vryheid Plaza Taxi Rank in Vryheid into Stretch Crescent Road, turn left into R69, continue and turn right into P274, continue and pass Mnyathi Post Office and continue to Msahweni Store Taxi Rank and return.

12.11 Route 9 - FROM VRYHEID PLAZA TO DANNY DALTON

From Vryheid Plaza Taxi Rank into Church Street, continue with the same Road, join R34, continue with the same Road, to Danny Dalton and return along the same route.

12.12 Route 10 - FROM VRYHEID PLAZA TO SKOLBERG

From Vryheid Plaza Taxi Rank into Church Street, turn right into Emmet Street, join R33, continue with the same Road and turn left into Skolberg Taxi Rank and return.

12.13 Route 11 - FROM VRYHEID PLAZA TO HLOBANE

From Vryheid Plaza Taxi Rank into Stretch Crescent Road, turn left into R69 and turn right into P49 and proceed to Hlobane Taxi Rank.

12.14 Route 13 - FROM BHEKUZULU TAXI RANK TO VRYHEID PLAZA

From Bhekuzulu Taxi Rank into R69, turn right into Stretch Crescent, continue with the same Road and join Church Street, continue with same Road and turn left into West Street, continue with the same Road and turn left into South Street, continue with the same Road and turn right into Stretch Crescent and turn left into Bhekuzulu Taxi Rank.

12.15 Route 14 - FROM VRYHEID PLAZA TO ZUNGWINI

From Vryheid Plaza Taxi Rank, into Utrecht Street, continue with the same Road and join P34/4 continue with the same Road and turn left into D349 to Zungwini Taxi Rank and return.

CONDITIONS:

1) Picking up or setting down of passengers only permitted at Ranks and authorised Taxi Stops.

2)Charter Service to be allocated only to INDEFINITE Operating Licences.

12.16 ROUTE 16 CHARTER SERVICE:

FROM VRYHEID TAXI RANK TO POINTS WITHIN THE PROVINCE OF KWAZULU-NATAL AND RETURN.

12.17 Route 0

CONDITIONS:

1. Passengers may be picked up and / or set down only at designated Taxi Rank or Taxi Stop, which shall exclude Bus Stops.

2.On the In Bound Trip Durban, no passengers may be picked up en route from leaving Vryheid, until reaching the Durban Station Taxi Rank.

3.On the return trip to Vryheid, no passengers may be set down until reaching Vryheid.

4.Entry or Ranking on private property is not permitted without written permission of the landlord, a copy of which must be supplied to the board.

5. Without having entered into an agreement with other operator on a common route, as contemplated by Section 88 (2)(B) of Act 22 of 2000, the picking up or setting down of passengers on such route is not permitted. A copy of such agreement must be supplied to the Board.

6. Rank Permits are required for all Ranks, in particular for: Durban, Johannesburg, Empangeni, Newcastle and Pongola.

7. Picking up or setting down of passengers only permitted at Ranks and Authorised Taxi Stops.

8. Charter Service to be allocated only to INDEFINITE OPERATING LICENCES.



LGKZNG06-2017-MAY

REGION: ALL

12.18 ROUTE 18

VRYHEID PLAZA TAXI RANK TO NQUTHU

From Vryheid Taxi Rank into Church Street and join R34,continue with the same Road and turn left at Bloodriver into P54,continue with the same Road and turn left into Nguthu Taxi Rank.

RETURN JOURNEY: SAME AS FORWAR JOURNEY.

From Vryheid Plaza Taxi Rank into Church Street then turn left into East Street and join R34 continue with the same Road and turn right into P463 continue with the same Road into Emondlo and continue pass Mondlo and turn left into P54 continue with the same Road and turn left into Nguthu Taxi Rank.

RETURN JOURNEY SAME AS FORWARD JOURNEY.

12.19 ROUTE 19

VRYHEID PLAZA TAXI RANK TO LADYSMITH

From Vryheid Plaza Taxi Rank into Church Street and join R34 with become R33 continue with same Road pass Dundee join R602 pass Glencoe, continue with the same Road and join N11 and continue with the same Road until reach Ladysmith Taxi Rank.

RETURN JOURNEY: SAME AS FORWARD JOURNEY.

12.20 ROUTE 20

VRYHEID PLAZA RANK TO NKANDLA

From Vryheid Plaza Taxi Rank into Church Street, and join R34, continue with the same Road and turn left into P54 at Bloodriver, continue with the same Road pass Nquthu continue with the same Road and turn right into Fort Luwis, continue with the same Road until Nkandla Taxi Rank.

RETURN JOURNEY: SAME AS FORWARD JOURNEY.

2)

4)



GAZETTE

LGKZNG06-2017-MAY

REGION: ALL

Application Number: APP0088009

Applicant: ILIOS TRAVEL (PTY) LTD ID NO. 2005/026657/07

Association: NOT AVAILABLE

ID NO. NOT APPLICABLE

7) Type of application: NEW OPERATING LICENCE

9) Vehicle Type: OTHER 11) Region: DURBAN CENTRAL

Existing Licence Holder: NOT APPLICABLE 5)

6) **Existing Licence Holder Address:** NOT APPLICABLE

Applicant Address:

PO BOX2557

CLEREMONT 7702

8) **Operating Licence Number:** NOTAVAILABLE

Gazette Number: LGKZNG06-2017-MAY

10) 1 X 6 (SEATED) + 0 (STANDING)

FROM 46 MADELINE ROAD MORNING SIDE NO.10 BOSHOFF STREET TO PRE-ARRANGED PICK UP POINTS TO PRE-ARRANGED TOURIST ATTRACTIONS WITHIN THE PROVINCE OF KAZULU-NATAL



LGKZNG06-2017-MAY

REGION: ALL

1) Application Number: APP0088021

3) Applicant: ILIOS TRAVEL (PTY) LTD ID NO. 2005/026657/07 Association: NOT AVAILABLE

Existing Licence Holder: NOT APPLICABLE

ID NO. NOT APPLICABLE

2) Gazette Number: LGKZNG06-2017-MAY

4) **Applicant Address:** 17 BOFORS CIRCLE CAPETOWN 7702

Existing Licence Holder Address:

NOT APPLICABLE

7) Type of application: NEW OPERATING LICENCE

9) Vehicle Type: MINIBUS

Operating Licence Number: NOTAVAILABLE 8)

1 X 6 (SEATED) + 0 (STANDING)

11) Region: DURBAN WEST

FROM 46 MADELINE ROAD MORNING SIDE TO PRE-ARRANGED PICK UP POINTS TO PRE-ARRANGED TOURIST ATTRACTIONS WITHIN PROVINCE OF KWAZULU-NATAL AND RETURN WITHIN RSA.



LGKZNG06-2017-MAY

REGION: ALL

Application Number: APP0088134

Applicant: MV NGCOBO **ID NO.** 5607095791080 Association: NOT AVAILABLE 2) Gazette Number: LGKZNG06-2017-MAY

4) **Applicant Address:** PO BOX 110 **UNDERBERG** KWA ZULU NATAL 3257

Existing Licence Holder: NOT APPLICABLE

ID NO. NOT APPLICABLE

Existing Licence Holder Address: 6)

NOT APPLICABLE

Type of application: NEW OPERATING LICENCE

Operating Licence Number: NOTAVAILABLE 8)

9) Vehicle Type: OTHER **10)** 1 X 0 (SEATED)

11) Region: UGU-OGWINI

12.1 Ngisuka ekhaya ngihambe ephasijini ngiyongena emgwaqeni D-

2160, ngijike ngo right Ngiqhubeke njalo ngiyongena ngo right ngaka Skhotheni estolo

kumgwaqo P-429, ngihambe ngiqonde ngize ngifike eKilmun

ngingene ngaka left kumgwaqo L-2092, Ngiqhubeke ngiye ka shoba nase Thonsini ngingene ngo right

kumgwaqo L-2121, bese ngibuyele emuva ngingene ngo left

kumgwaqo L-2122 evuleni nase Langeni location.



LGKZNG06-2017-MAY

REGION: ALL

1) Application Number: APP0088150

Applicant: NW NHLAPO ID NO. 4101095268084

Association: MADADENI TAXI OWNERS ASSOCIATION

5) Existing Licence Holder: NOT APPLICABLE

ID NO. NOT APPLICABLE

2) Gazette Number: LGKZNG06-2017-MAY

4) Applicant Address: P O BOX 141509 MADADENI KWAZULU-NATAL 2951

6) Existing Licence Holder Address:

NOT APPLICABLE

7) Type of application: NEW OPERATING LICENCE 8) Operating Licence Number: LKNKZN0128678

9) Vehicle Type: MINIBUS 10) 1 X 15 (SEATED) + 0 (STANDING)

11) Region: AMAJUBA

12.1 ROUTE 10

JOBSTOWN / EMASONDEZA ROUTE

From Kwadanisa stop Jobgstown, turn right on Road D1335, Via Zuka Trust Farm, turn left Jobstown School and Isikhalisezwe S. Primary School, proceed across Theku River, via Maskraal proceed straight, enter Section Madadeni, turn right at Iscor Hostel, via Iscor Hostel (Ingqayi Hostel) proceed straight turn left at eMatsheni Amhlophe, turn right at corner house KwaMdlalose proceed straight turn left Shoprite Checkers enter Checkers approved Taxi Rank off-load and return with same route to Masondeza.

ALTERNAIVE ROUTE

From KwaMdlalose corner house proceed straight via Checkers Shopping Center, via Section 3 Clinic, turn right at road intersection proceed straight via KwaSibali turn left at Methodist Church proceed straight via Section 1 Taxi Rank via Ekhuzani, via Embongolweni, via BP Garage, via Ikhwezi Section, via Madadeni Police Station at the robot turn left proceed straight enter Magistrate and Welfare Office parking and load / offload. Return the same route to Madadeni Checkers.

12.2 ROUTE 21

NEWCASTLE TAXI RANK TO NEWCASTLE TOWNLANDS

From Taxi Rank into Terminus Street turn left at Voortrekker Street turn left into Kirkland Street, turn left into Allen Street, proceed straight turn right at Drakensburg Drive proceed straight, via Monte Vista, turn left into Aquamarine Drive, turn right into Amethyst Road proceed straight turn right at Drakensburg Drive, turn left into Victoria Road proceed straight via Amajuba Lodge, Checkers Shopping Centre, turn right at robot into Allen Street pick and drop to and from. Return with same route to Newcastle Taxi Rank.

12.3 ROUTE 23

FROM NEWCASTLE TAXI RANK TO MONDLO

From approved Taxi Rank in Newcastle proceed straight across Terminus Street into Voortrekker Street, turn left at Kirkland Street, turn right at Allen Street proceed straight, Via Arbor Park Suburb. Turn left enter N11 Road, Turn right into P483 Road via Osizweni to Utrecht, turn right at Utrecht Road intersection enter Road R34 Road. Proceed straight at Blood River proceed straight across R33 Road enter P54 Road to Nquthu, turn left at KwaGrace Shopping Centre proceed straight on that Road enter Mondlo. Turn left to Mondlo Taxi Rank. Return same route to Newcastle.



LGKZNG06-2017-MAY

REGION: ALL

12.4 ROUTE 28 FROM NEWCASTLE TO PONGOLA

From Newcastle Taxi Rank proceed straight across Terminus Street turn left at Kirkland Street turn right at Allen Street (Main Street) proceed straight via Arbor Park Suburb turn left enter N11 road, proceed straight turn right into R483 via Osizweni to Utrecht turn right at Utrecht road Intersection enter R34 road proceed straight turn left at Bloodriver Road intersection enter R33 and R34 proceed straight via Stilwater BP Garage turn right at cross road before reaching Vryheid proceed on R34 via Bhekzulu Township enter R69 road via Louwsburg turn left at Road intersection enter r66 road via Magudu, turn left enter N2 Road proceed straight enter Pongola Taxi Rank return same route to Newcastle.

12.5 ROUTE 39 FROM NEWCASTLE TO FRANKFORT

From Newcastle Taxi Rank exit with Volktrekker Street and turn left to 34 Kirkland Street and turn left to 31 Allen Street and turn left to road R34 turn right to R103 and turn left to R34 enter with back street Frankfort with right and turn right Namahadi Street enter into Approved Taxi Rank in Franfort and return using the same route

12.6 ROUTE 42 FROM NEWCASTLE TO NORMANDIEN

From Newcastle Taxi Rank exit with Terminus Street turn left with Sutherland Street turn right with Scott Street to Lennoxton with Road P39 to Normandien pick and drop returning using same route.

12.7 ROUTE 43 FROM NEWCASTLE TO UTRECHT

From Newcastle Taxi Rank with Vortrekker Street turn left to 34 Kirkland Street and turn left to 31 Allen Street and turn left to join N11 road turn right to Utrecht Road and turn left to Utrecht into Approved Taxi Rank and return back using the same route.

12.8 ROUTE 45 FROM NEWCASTLE TO DUNDEE

From Newcastle approved Taxi Rank proceed across Terminus Street, enter Voortrekker Street turn left to Kirkland Street, turn right enter Allen Street, proceed turn left to N11 proceed straight turn left to R621 via NDH enter proceed straight via Hutternsprut turn left to Dundee enter Landman Street turn left enter Dundee approved Taxi Rank return with same route to Newcastle.



LGKZNG06-2017-MAY

REGION: ALL

1) Application Number: APP0088152

Applicant: NW NHLAPO ID NO. 4101095268084

Association: MADADENI TAXI OWNERS ASSOCIATION

2) Gazette Number: LGKZNG06-2017-MAY

4) Applicant Address: P O BOX 141509 MADADENI KWAZULU-NATAL 2951

6) Existing Licence Holder Address:

NOT APPLICABLE

5) Existing Licence Holder: NOT APPLICABLE

ID NO. NOT APPLICABLE

Type of application: NEW OPERATING LICENCE 8) Operating Licence Number: LKNKZN0128503

9) Vehicle Type: MINIBUS 10) 1 X 15 (SEATED) + 0 (STANDING)

11) Region: AMAJUBA

Vehicle Type: MINIBOS

12.1 ROUTE 1 From KwaHofina Canan Section new settlement housing and the riverside proceed straight on road between Section 3 and Riverside Housing at four way stop proceed straight via Methodist Church via Section 1 Clinic and Taxi Rank,turn right at Section 1 Rank proceed straight turn left at KwaMavuso Corner house proceed straight turnleft at Lutheran Church proceed straighr turn right at Embongolweni Church,via BP Garage via Amajuba District Office Ikhwezi Section and via SAPS Station Madadeni at robot turn right to Ingagane intersection,turn right at the robot crossing Ingagane River via Matukusa New Township at Keyway Motors (Mastukusa) robot proceed straight via Railway Station Karbochem,turn left enter Road N11 and turn right into Allen Street to Newcastle,via Arbor Park Town Houses,proceed on Allen Street enter Newcasle,turn left at Kirkland Street,turn right at Voortrekker Street proceed straight across Terminus Street Taxi Rank return with same route to Madadeni Township.

OR

Turn right at Keyway Motors robot into Albert Wesswls Road via Emabhodini(Newcasle Textile Industries and heavy engineering industry), proceed straight Engen Garage via Four way stop proceed straight, turn right at robot via Kardbro Testing Station, turn right enter Hardwick Street, turn left at Kings Hotel into Harding Street proceed straight, turn right at BP Garage and Bradrows Furthers, into Allen Street proceed straight, turn left at Kirklands Street, turn right into Voortrkker Street proceed straight across Terminus Street enter Newcasle approved Taxi Rank return with same route to Madadeni Township.

12.2 ROUTE 1

MADADENI TO NEWCASTLE

From KwaHofina eCanan Section new settlement housing and the riverside proceed straight on road between Section 3 and Riverside Housing at four way stop proceed straight via Methodist Church via Section 1 Clinic and Taxi Rank, turn right at Section 1 rank proceed straight, turn left at KwaMavuso Corner house proceed straight, turn left at Lutheran Church proceed straight, turn right Embongolweni Church, via BP Garage, via Amajuba District Office Ikhwezi Section and via SAPS Station Madadeni at Robot, turn right to Ingagane intersection, turn right at the robot crossing Ingagane River via Railway Station Matukusa New Township at Keyway Motors (Matukusa) robot proceed straight via Railway Station Karbochem, turn left enter Road N11 and turn right into Allen Street to Newcastle, via Arbor Park Town Houses, proceed on Allen Street enter Newcastle, turn left at Kirkland Street, turn right at Voortrekker Street proceed straight across Terminus Street Taxi Rank. Return with the same route to Madadeni Township.

OR

Turn right at Keyway Motors robot into Albert Wessels Road via Emabhodini (Newcastle Textile Industries and heavy engineering industry. Proceed straight via Engine Garage. Via Four way stop proceed straight, turn right at robot via Kardbro Testing Station, turn right enter Hardwick Street, turn left at Kings Hotel into Harding Street proceed straight, turn right at BP Garage and Brad lows Furnishers, into Allen Street proceed straight, turn left at Kirkland Street, turn right into Voortrekker Street proceed straight across Terminus Street enter Newcastle approved Taxi Rank. Return with same route to Madadeni Township.



LGKZNG06-2017-MAY

REGION: ALL

12.3 ROUTE 2

From Madadeni Library and Community Hall, turn left via Beer Wholesale, turn right at robot, and proceed via Amajuba College via Magistrate Office.

OF

From Madadeni Library, turn right to Road intersection between Section 2 and 3, turn left via KwaSbali Tavern (between 2 and 3), turn left Methodist Church, proceed via Section 1 Clinic via Khuzani Shopping Centre, proceed straight via BP garage, via Amajuba District Municipality Office, via Ikhwezi Section/Police Station, Turn right at Robot, turn right to Ingagane Road intersection. Turn right at the robot crossing Ingagane River; via Matukusa New Township at Keyway Motors (Matukusa) robot proceed straight via Railway Station Karbochem. Turn left er Road N11 and right into Allen Street to Newcastle via Arbor Park Town houses, proceed on Allen Street enter Newcastle. Turn left at Kirkland Street, turn right at Voortrekker Street proceed across Terminus Street enter approved Newcastle Taxi Rank. Return with the same route to Madadeni Township.

12.4 ROUTE 3

From Madadeni High School turn right at eMatsheni Amhlophe via eNyokeni Section 3, turn left Vodacom Containers via Bhekukuphiwa Restaurant, left at eHashini Stop via St John Church, turn right towards Shoprite Centre, right at Clinic No.7, via KwaSbali Tavern, turn left at Methodist Church, via Clinic No.1 at Section 1 via Section1, turn left at BP Garage, via Amajuba Municipality Office, via Ikhwezi Section, via Madadeni Police Station, turn right at robot, right at Ingagane intersection Robot, enter Road 0483 from Utrecht, Osizweni to Newcastle, turn right at Keyway Motors to Emabhodi, via Protection Service turn enter right Allen Street at keyway Motors proceed straight, via Railway Station via Karbochem off-ramp turn left enter N11, turn right at Allen Street to Newcastle, proceed on Allen Street, turn left at Kirkland Street, turn right at Voortrekker Street, proceed across Terminus Street enter approved Newcastle Taxi Rank. Return with same route to Madadeni Township.

ALTERNATE: ROUTE 3

Starting point same as above but at Keyway Motors proceed straight, via Railway Station, via Karbochem offramp, turn left enter N11, Turn right at Allen Street to Newcastle, proceed straight via Arbor Park Suburbs proceed along Terminus Street enter Newcastle approved Taxi Rank. Return same route to Madadeni Township.

12.5 ROUTE 4

From KwaBester (turn off to Iscor), via Hostel, via Egesini, right at road intersection, right at Zenzele T-junction (between 4 and 5), via Wall to Wall shop, via Surgery, via Ezincwadini, via Mazibuye Testing Station, left of right via Amajuba College, via Magistrates Office, via Police Station, turn right at Ingagane Intersection and robot. At Keyway Moors proceed straight via Railway Station, via Karbochem, turn left or enter N11 Road, turn right at Allen Street, via Arbor Park, Police Station/Newcastle High School, turn left at Kirkland Street, turn right at Voortrekker Street proceed across Terminus Street enter approved Newcastle Taxi Rank. Return with same route to Madadeni Township.

OR

From bester Stop T-disjunction (Iscor PTY LTD), turn off. Turn left at eMatsheni Amhlophe proceed straight via Old KZT Depot, via World of Praise Church, turn right at T-junction, turn left at Robot Beer Wholesale, Enter road between Section 2 East and Section 5 West, turn right proceed on road, via Section 5, Amajuba College, Magistrates Office and Police Station proceed to Ingagane T-Junction, turn right to Ingagane intersection. At Keway Motors (Matukusa) robot proceed straight via Railway Station Karbochem, turn left enter Road 11 and turn right into Allen Street to Newcastle. Via Arbor Park Town houses, proceed on Allen Street enter Newcastle, turn left at Kirkland Street, turn right at Voortrekker Street proceed across Terminus Street enter approved Newcastle Taxi Rank. Return with same route to Madadeni Township.



LGKZNG06-2017-MAY

REGION: ALL

12.6 ROUTE 5

From Zenzele Shopping Centre, turn right at Madadeni Hospital, turn left at Thokoza Shopping Centre, turn right at School for Deaf, turn left Clinic No.5, Section5, via Ntobeko L. P. School, turn left or right Amajuba College, via Magistrate Office, via Police Station, Turn right to Ingagane intersection, turn right at the robot crossing Ingagane River, via Matukusa new Township. At keway Motors (Matukusa) robot turn right at intersection between 5 and 2 towards Beer Wholesale, turn left at robot, proceed. Turn left at Clinic 3 Section 3 via KwaSibali tavern, Turn left at Methodist, via Section I, via Amajuba District Office, via Khuzani Shopping Center, left at BP Garage, via Magistrate via Amajuba District, via Ikhwezi Section, turn right at Madadeni Police Station robot, proceed straight turn right into P483 road to Matukusa new settlement (pick and drop) proceed straight, turn at Keway Motors into Asiphephe Road proceed straight enter Albert Wessels drive to Newcastle Textile Industries offload and load all around Textile Industries or return with same route to Madadeni approved taxi Rank.

Proceed turn left at Clinic 3 Section 3 via KwaSbali Tavern, left at Methodist, via Section 1, via Amajuba District Office, via Khuzani Shopping Center, left at BP Garage via Magistrates Office via Amajuba District via Ikhwezi Section, right at Madadeni Police Station robot, proceed to Newcastle or return with same route to approved Checkers Taxi Rank.

12.7 ROUTE 6

From Brewery (Sorgum Beer) Town Miles Tavern (KwaMsimango), turn left at Brewery, via Ithala Industrial site at Section 6, turn right across road Moyomuhle Taxi Rank, Turn right at KwaDlamini Corner House between Hospital and Section 6, proceed straight, turn left Zenzele Shopping Center at Section 5, proceed between Section5 and Madadeni Hospital. Turn right at road intersection Short Homes. Via Cripple Centre via Education (Office Circuit Office) road between Section 5 opening veld, via Amajuba Technology Centre, left enter road from old KZT depot, Beer Wholesaler, via Amajuba College, via Magistrate Office proceed straight to Ingagane River, via Matukusa new Township. At Keway Motors (Matukusa) robot proceed straight via Railway Station, Karbochem, turn left enter road N11 and return right into Allen Street to Newcastle, via Arbor Park Town Houses, proceed on Allen Street enter Newcastle, turn left at Kirkland Street, turn right at Voortrekker Street, proceed across Terminus enter approved Newcastle Taxi Rank. Return with same route to Madadeni Township.

12.8 ROUTE 7

From N Section Taxi Rank KwaNyembe, turn right enter P Section enter road from P1 Stop, via Post Box, turn left at Stafford Clinic or right. Turn right enter M Section. Turn right at road intersection via Dedangifunde High School, turn left Muzikayise Junior Primary, turn right enter L Section straight turn left on road between Section 7 and Section 6 to Madadeni Brewery via Virginia Supermarket, via Madadeni Light Industries, via Binda Hardware Moyomuhle Taxi Rank and Community Centre. At robot turn right enter Main Road P483 from Newcastle to Osizweni, Buffalo flats and Utrecht to Newcastle at Ingagane robot cross-over Ingagane River turn left at Keyway Motors robot into Asiphephe Road enter Albert Wessels Road. Via light and textile Industries eMabhodini to Newcastle via Protection Service turn right Allen Street proceed turn left at Kirkland Street, turn right at Voortrekker Street proceed across Terminus Street, enter approved Newcastle Taxi Rank. Return with same route to Madadaeni Township.



LGKZNG06-2017-MAY

REGION: ALL

12.9 Route 8

From R-Section Taxi Rank R826 House right, enter road between R-Section and Section 6, turn left Rasta Pazza Shop, straight, via Zenzele Shopping Complex, via Madadeni Hospital, turn right at intersection, via Cripple Centre and via Circuit Office, via Amajuba Technology Centre, turn left enter Section 2, via Amajuba College, via Magistrates Offices and Madadeni Police Service, turn left at Ingagane intersection robot Road 483, via Matukusa new settlement, at Amatukusa robot, turn right into Asiphephe Road, proceed straight enter Albert Wessels Road, via Emabhodini Textile and Light Industies.

ALTERNATIVE ROUTE

From Egesini Section 7 R via Khulakahle Creche, via Mcebowolwazi Primary School, turn right at Mcebowolwazi Primary School, turn left at L Post Office Box, turn left at House L597, turn right at Mazulu High School, turn left at Zenzele Supermarket, via Madadeni Hospital, turn right at road intersection, via Cripple Centre, via Education Circuit Office, via Amajuba Technology, turn left, enter Section 2 road, via Amajuba College, via Magistrates Office and SAPS Station, proceed straight, via Ikhwezi Station, turn right at Asiphephe Road, eneter Albert Wessels Road, via Amabhodini proceed straight, via Protection Services, turn right, enetr Allen Street, proceed straight, turn left at Kirkland Street, turn right at Voortrekker Street, proceed across Terminal Street, enter Newcastle Approved Taxi Rank and return with same route to Madadeni Section

12.10 ROUTE 9

LISTER FARM/SIZANANI SCHOOL

Gravel Road, via Sizamokuhle Primary, via Family Pack Store, turn right straight, across the Theku River/Buthelezi Shop 1087, Via Hloniphani Rest on the right, enter P 1 Section (MTN Arial) Buhlebomshado Shop, turn left at Mkhulukhulu Store, turn right at Kusakusa/Something XM Section, via Eyakho Complex go straight via Ekuphakameni Store, turn left at Lokothwayo Brick Blocks, turn right at Ekhamduze Liquor Store L Section, via Madoda Butchery and Café Enterprise, turn right at Madadeni Brewery via Virginia Supermarket, via Madadeni Light Textile Industries, via Binda Building Material Supply Store, straight Moyomuhle Taxi Rank via Community Centre. At robot turn right enter main road from Newcastle to Osizweni Utrecht- straight across Ingagane River robot to the next robot via Keyway Motors, return right to Albert Wessels Drive or straight, via Railway Station Karbochem off-ramp, turn left enter N11 about 1 kilometer drive turn right into Allen Street, via Arbor Park straight into Town (Allen Street) turn left at Kirkland Street, turn right an drive across street enter approved Newcastle Taxi Rank.

12.11 ROUTE 10

JOBSTOWN / EMASONDEZA ROUTE

From Kwadanisa stop Jobgstown, turn right on Road D1335, Via Zuka Trust Farm, turn left Jobstown School and Isikhalisezwe S. Primary School, proceed across Theku River, via Maskraal proceed straight, enter Section Madadeni, turn right at Iscor Hostel, via Iscor Hostel (Ingqayi Hostel) proceed straight turn left at eMatsheni Amhlophe, turn right at corner house KwaMdlalose proceed straight turn left Shoprite Checkers enter Checkers approved Taxi Rank off-load and return with same route to Masondeza.

ALTERNAIVE ROUTE

From KwaMdlalose corner house proceed straight via Checkers Shopping Center, via Section 3 Clinic, turn right at road intersection proceed straight via KwaSibali turn left at Methodist Church proceed straight via Section 1 Taxi Rank via Ekhuzani, via Embongolweni, via BP Garage, via Ikhwezi Section, via Madadeni Police Station at the robot turn left proceed straight enter Magistrate and Welfare Office parking and load / offload. Return the same route to Madadeni Checkers.



LGKZNG06-2017-MAY

REGION: ALL

12.12 ROUTE 11

SIBHASHA (KILBARCHAN)

From Newcastle Taxi Rank, turn left into Terminus Street, Turn right at Voortrekker Street, turn left at Kirkland Street, and turn right at Allen Street.

OR

ALTERNATIVE

From Newcastle Taxi Rank, turn right at Terminus Street, turn left at Sutherland Street, turn left at Hospital via Provincial Hospital Newcastle Prison turn right into Allen Street, proceed turn right intoN11 Ladysmith Road, turn right to Indian Village return same route across N11, left into Kilbarchen Village, turn left at 4th Avenue return same route turn left into Ingagane Road, turn left to Kilbarchen Golf Club return same route turn left, at Buthelezi Street via Old PowerStation. Proceed straight into Ingagane Township; turn left into Ingagane Club into 3rd Avenue at Ingagane Township Office return with same route to Madadeni.

ALTERNATIVE ROUTE

From Newcastle Taxi Rank proceed across Terminus Street, turn left at Voortrekker Street, turn right at Kirkland Street, proceed straight turn left at Sutherland Street via Pick 'N Pay Shopping center via Technikon SA. Turn left at Hospital Street proceed straight turn right Allen Street via Arbor Park Suburb, turn left enter N11 turn right into P483 Road to Madadeni, Osizweni and Utrecht, turn right Karbochem via Karbochem proceed straight via Roy Point Cemetery, proceed straight enter Vezibuhle Settlement (known as Empongpongweni) return with the same route to Newcastle approved Taxi Rank.

ALTERNATIVE TO ROUTE 11

Turn right to Ballangeigch and return and turn left toVezibuhle

12.13 ROUTE 12

FROM MADADENI TO OSIZWENI TOWNSHIP

From Magistrate Office, Madadeni Township, turn left enter road between Section 2 and Municipality Offices. Turn right at BP Garage; proceed straight via Imbongolweni Church, via Khuzani Shopping Centre via Methodist Church. Sections 1 proceed straight at four way stop on road between riverside houses and Section 3 turn right at KwaMaboya. Via eHashini stop. Via St Hohn Church, turn right at Checkers Shopping Center via Clinic Section 3, turn left at Clinic, and proceed via Madadeni Library, via Beer Wholesale Deport, via Mazibuye Testing Station. Proceed straight, at Zenzele Shopping Center, turn right and turn left via Madadeni Hospital road between Section 6 and Madadeni Hospital, turn left at Amazulu High School, turn right at road intersection (road between Section 6 and section7), via Madoda Shopping Enterprise, turn right at Madadeni Brewery via Moyomuhle Taxi Rank, turn left at the robot enter road to Osizweni and Utrecht via nine mile stop, via Blaaubosch area, turn right at Empangeni, turn left enter Osizweni Township (South), proceed straight via Qhubimfundo S. P. School and via Xolani High School. Turn right at KwaMashu stop. Turn left at Mphazima Restaurant and Hlanganani Shopping Centre, proceed straight, turn right at road intersection via Osizweni Business are, via Post Office (Osizweni) and S.A.P.S. Station, turn left proceed straight to Top Tank, turn left KwaMbhoko (Sand Supply Deport) via Long Homes Housing, turn right at Matsheketsheni Section, via Kwa Bob Shopping Centre, and Maskophasini, turn left at Depot. On the third road from Khuzani Shopping Centre, turn right via KwaMakhanya Shopping Center, turn right at Kwa Vilakazi corner house, via 5 Star Centre and Fire Station Osizweni, turn right at T.V. Liquor Store. Proceed Straight via Kakalaspan Area (rural area) via Millenium Cash Store. Empompini return same route to Madadeni Township.



LGKZNG06-2017-MAY

REGION: ALL

12.14 ROUTE 13

IMPONDO/BAHLOKAZI

From Newcastle approved Taxi Rank, turn right at Terminus street, turn left at Gurtherland Street, turn right at Scotts Street, via Pick'n Pay Shopping Centre, proceed straight via Capricorna Hotel, enter Boundary Street at Lenoxton Township, proceed via Caltex Garage (Petrol), via Richview Civic Hall, via Bab's Scrap yard, via Ncandu Combined School, turn left at Chemsford Road, via Farmers Association Auction Sale, turn right to Road D502 to Ekuseni Youth Development Centre, enter Chempsford Road, proceed straight. At Chempsford Dam, turn right into Road R621 to Bahlokazi High School. Return with the same Road R621 from Haigh School via Chemsford Water Works. Return with the same route from Gijima School R621, turn right at Chelmsford Dam. Return with the same route to Newcastle approved Taxi Rank.

12.15 ROUTE 14

MADADENI TO NEWCASTLE

From P1 Section 7(P) proceed straight to Kwamakhulukhulu Supermarket, turn left at the corner proceed straight, turn right Engulubeni or Kusakusa enter M-Section 7, via Eyakho Shopping Complex proceed straight via Ekhamduze Store, turn left at Lokothwayo Brick & Tile Supply, turn right at EkhamduzeLiquor Store enter L Section proceed, straight turn right, at intersection, enter road between Section 7 (L0 and Section 6, turn left proceed straight, via Amazulu High School, turn left at Eyethu Motors Spares. Proceed straight on road between Madadeni Hospital and Section 6, turn left at Zenzele Shopping Centre enter road between Section 5 Madadeni Hospital, proceed straight turn right enter road Section 5 and open veld, via Cripple Centre, via Circuit Office, via Amajuba Technology Centre proceed straight turn left, via Amajuba College, via Magistrates Office, via Madadeni Police Station proceed straight across robot, turn right on P483 road, to Newcastle, via Matukusa new settlement, turn right Keyway robot enter Asiphephe road proceed straight enter Albert Wessels Drive, via Emabhodini proceed straight via Engine Garage, proceed straight across 4 Way stop turn right at robot into Faraday Street, via Kadbro Vehicle Testing enter Hardwick Street, turn or proceed straight, via Vlam Crescent turn right at Hardwick street proceed straight, turn left Kings Hotel enter Harding Street proceed straight, turn left. Allen Street proceed straight, turn left at Kirkland Street, turn right at Voortrekker street proceed straight Terminus enter approved Newcastle Taxi rank. Return same route to P1 Section7.

12.16 ROUTE 20

MADADENI SHOPPING CENTRE TO ALL SECTIONS

From Madadeni Shoprite Shopping Centre to all Sections within Madadeni Township. Pick and drop to and from and turn to Madadeni Shoprite Shopping Centre.

12.17 ROUTE 21

NEWCASTLE TAXI RANK TO NEWCASTLE TOWNLANDS

From Taxi Rank into Terminus Street turn left at Voortrekker Street turn left into Kirkland Street, turn left into Allen Street, proceed straight turn right at Drakensburg Drive proceed straight, via Monte Vista, turn left into Aquamarine Drive, turn right into Amethyst Road proceed straight turn right at Drakensburg Drive, turn left into Victoria Road proceed straight via Amajuba Lodge, Checkers Shopping Centre, turn right at robot into Allen Street pick and drop to and from. Return with same route to Newcastle Taxi Rank.



LGKZNG06-2017-MAY

REGION: ALL

12.18 ROUTE 23

FROM NEWCASTLE TAXI RANK TO MONDLO

From approved Taxi Rank in Newcastle proceed straight across Terminus Street into Voortrekker Street, turn left at Kirkland Street, turn right at Allen Street proceed straight, Via Arbor Park Suburb. Turn left enter N11 Road, Turn right into P483 Road via Osizweni to Utrecht, turn right at Utrecht Road intersection enter Road R34 Road. Proceed straight at Blood River proceed straight across R33 Road enter P54 Road to Nquthu, turn left at KwaGrace Shopping Centre proceed straight on that Road enter Mondlo. Turn left to Mondlo Taxi Rank. Return same route to Newcastle.

12.19 ROUTE 28

FROM NEWCASTLE TO PONGOLA

From Newcastle Taxi Rank proceed straight across Terminus Street turn left at Kirkland Street turn right at Allen Street (Main Street) proceed straight via Arbor Park Suburb turn left enter N11 road, proceed straight turn right into R483 via Osizweni to Utrecht turn right at Utrecht road Intersection enter R34 road proceed straight turn left at Bloodriver Road intersection enter R33 and R34 proceed straight via Stilwater BP Garage turn right at cross road before reaching Vryheid proceed on R34 via Bhekzulu Township enter R69 road via Louwsburg turn left at Road intersection enter r66 road via Magudu, turn left enter N2 Road proceed straight enter Pongola Taxi Rank return same route to Newcastle.

12.20 ROUTE 29

NEWCASTLE TAXI RANK TO DANNHAUSER

From Newcastle Taxi Rank enter Terminus Street, turn left at Voortrkker Street turn left Kirkland Street, turn right into Allen Street proceed straight via Arbor Park Suburb, turn right into N11 Road proceed straight via Ballengich turn left into R621 road to Skobarin Settlement proceed straight turn right enter Dannhauser Town turn left to Dannhauser approved taxi rank, return with same route to Newcastle.

12.21 ROUTE 30

FROM NEWCASTLE TO VOLKRUST

From Newcastle Taxi Rank exit with Voltreker Street turn left to R34 Kirkland Street and turn left to 31 Allen Street turn left to N11 road Volkrust enter to Volkrust with Laingnek Street turn left to Sarel Cilliers Street and turn right into approved Volkrust Taxi Rank and return right with Louwes Street turn right to Laingsnek Street returning using the same route.

12.22 ROUTE 31

FROM NEWCASTLE TO STANDERTON

From Newcastle Taxi Rank exit with Volktreker Street turn left to R34 Kirkland Street and turn left 31 Allen Street and turn to join road N11 to Volkrust to enter Volkrust with Laingsnek Street and turn left to Joubert and turn right to Danpienaar Street road R23enter Standerton with Botha Street turn right to Vry Street enter to approved Stranderton Taxi Rank exit with Andries Pretorius Street and return using the same route.

12.23 ROUTE 33

FROM NEWCASTLE TO ERMELO

From Newcastle Taxi Rank exit with Volktrekker Street and turn left to 34 Kirkland Street and turn left to 31 Allen Street and turn left to join N11 Road to Volkrust enter to Volkrust with Laingsnek Street Aremesfort enter with N11 road to Ermelo with Kirk Street and turn right to Joubert Street and turn left to Ennis Street And turn right to Naude Street to Approved Ermelo Taxi Rank and return using the same route,



LGKZNG06-2017-MAY

REGION: ALL

12.24 ROUTE 34

FROM NEWCASTLE TO PIET RETIEF

From Newcastle Taxi Rank exit with Volktrekker Street and turn left to R34 Kirkland Street and turn left to 31 Allen Street and turn left Volkrust Road N11 Road to Volkrust with Laingsnek Street and turn right to road R543 to Wakkerstroom to Amabola enter with R543 to Piet Retief enter with Kruger Street and turn with West End Street and turn left with Brand Street and turn left with Mark Street enter into approved Taxi Rank in Piet Retief and return using the same route.

12.25 ROUTE 36

FROM NEWCASTLE TO BETHAL

From Newcastle Taxi Rank exit with Voltrekker Street and turn left to R34 Kirkland Street and turn left to 31 Allen Street enter to Volkrust with Laingsnek to Ameefoort N11 enter with Scheping Street turn left to Sybrands Van Nie Kerk Street R39 to Margezon enter with R39 turn right to R17 turn right to R39 to Bethal turn left N17 Ermelo Road enter to Bethal Schweping Street turn left to Church Street turn left and turn right to Cler Street to approved Taxi Rank to Bethal and return using the same route.

12.26 ROUTE 37

FROM NEWCASTLE TO MEMEL

From Newcastle Taxi Rank exit Voltrekker Street turn left to 34 Kirk Street turn left to 31 Allen Street and turn left to road R34 to Memel turn right with Eelifees Street to Approved Memel Taxi Rank and return using the same route.

12.27 ROUTE 38

FROM NEWCASTLE TO VREDE

From Newcastle Taxi Rank exit with Volktrekker Street turn left to 34 Kirkland Street turn left to 31 Allen Street and turn left to Vrede and turn right to R543 turn left with Kerk Street and turn right with Cillers Street to Approved Vrede Taxi Rank and return using the same route.

12.28 ROUTE 39

FROM NEWCASTLE TO FRANKFORT

From Newcastle Taxi Rank exit with Volktrekker Street and turn left to 34 Kirkland Street and turn left to 31 Allen Street and turn left to road R34 turn right to R103 and turn left to R34 enter with back street Frankfort with right and turn right Namahadi Street enter into Approved Taxi Rank in Franfort and return using the same route

12.29 ROUTE 41

FROM NEWCASTLE TO AMERSFOORT

From Newcastle Taxi Rank exit with Terminus Street turn left with 34 Kirkland Street and turn left to 31 Allen Street and join N11 road to Volkrust enter Volkrust with Laingsnek Street N11 Amersfoort enter with Scheding Street into Approved Taxi Rank and return.

12.30 ROUTE 42

FROM NEWCASTLE TO NORMANDIEN

From Newcastle Taxi Rank exit with Terminus Street turn left with Sutherland Street turn right with Scott Street to Lennoxton with Road P39 to Normandien pick and drop returning using same route.



LGKZNG06-2017-MAY

REGION: ALL

12.31 ROUTE 46

FROM MADADENI CHECKERS TO GERMISTON

From Madadeni Checkers left to Beerwhoale turn right between section 5 and section 2 turn right to Majuba College pass Magistrate Office proceed to turn right at Ingagane River proceed to Matukuza robot proceed straight via Railway Station Karbochem turn left enter road N11 and turn right into Allen Street to Newcastle left R34 right R103 right N3 right M2 North left to Railway Street Germiston Taxi Rank and return.

12.32

ROUTE 35 FROM NEWCASTLE TO WITBANK

From Newcastle Taxi Rank exit with Voltrekker Street and turn left to 34 Kirkland Street and turn left into 31 Allen Street enter Volkrust with Laingsnek Street to Amesfoort N11 enter with Scheoing Street turn left to Sybrand Van Nie Kerk Street R39 to Margezon enter with R39 turn right to R17 turn left to R39 to Bethal enter with R545

CONTINUES ON PAGE 130 - PART 2



KwaZulu-Natal Province KwaZulu-Natal Provinsie Isifundazwe saKwaZulu-Natali

Provincial Gazette • Provinsiale Koerant • Igazethi Yesifundazwe

(Registered at the post office as a newspaper) • (As 'n nuusblad by die poskantoor geregistreer) (Irejistiwee njengephephandaba eposihhovisi)

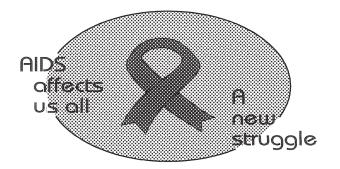
PIETERMARITZBURG

Vol. 11

15 JUNE 2017 15 JUNIE 2017 15 KUNHLANGULANA 2017 No. 1838

Part 2 of 3

We all have the power to prevent AIDS



Prevention is the cure

AIDS HEWUNE

0800 012 322

DEPARTMENT OF HEALTH

N.B. The Government Printing Works will not be held responsible for the quality of "Hard Copies" or "Electronic Files" submitted for publication purposes







AND RETURN.

GAZETTE

LGKZNG06-2017-MAY

REGION: ALL

1)	Application Number: APP0088295	2)	Gazette Number: LGKZNG06-2017-MAY		
3)	Applicant: SM MKHWANAZI ID NO. 7106055804080 Association: NHLABANE TAXI ASSOCIATION	4)	Applicant Address: PO BOX 7663 EMPANGENI 3910		
5)	Existing Licence Holder: NOT APPLICABLE ID NO. NOT APPLICABLE	6)	Existing Licence Holder Address: NOT APPLICABLE		
7)	Type of application: NEW OPERATING LICENCE	8)	Operating Licence Number: NOTAVAILABLE		
9) Vehicle Type: MINIBUS 10) 1 X 1			1 X 15 (SEATED) + 0 (STANDING)		
11)	1) Region: UTHUNGULU				
12.1 FROM SOKHULU TAXI RANK INTO ZM 350, TURN RIGHT TO N2-R102 TO MTUBATUAND RETURN.		O N2-R102 TO MTUBATUBA TAXI RANK DIRECT			
12.2 2. FROM SOKHULU TAXI RANK INTO ZM 350, CONTINUE WITH ZM 350 AND C MBONAMBI TAXI RANK, DIRECT AND RETURN.		NITH ZM 350 AND CROSS N2 R102 TO KWA-			
12.3	3. FROM SOKHULU TAXI RANK INTO ZM350, TURN D1559, TURN RIGHT INTO RBM ROAD, CONTINUE ONLY, ANGLERS ROD, RIGHT TO JOHN ROSS PAIDIRECT AND RETURN.	WITH P	515, VIA MEERENSEE, DROP PASSENGERS		
12.4	4. FROM SOKHULU TAXI RANK INTO ZM350, LEFT DROP PASSENGERS ONLY, ANGLERS ROD, CON				



LGKZNG06-2017-MAY

REGION: ALL

	ATTE	Province of KwaZulu-Natal		REGION: ALL	
1)	Application	Number: APP0088397	2)	Gazette Number: LGKZNG06-2017-MAY	
3)	Applicant: B ID NO. 7204 Association		4)	Applicant Address: PO BOX 4600 EMPANGENI 3880	
5)		ence Holder: NOT APPLICABLE APPLICABLE	6)	Existing Licence Holder Address: NOT APPLICABLE	
7)	Type of app	lication: NEW OPERATING LICE	NCE 8)	Operating Licence Number: NOTAVAILABLE	
9)	Vehicle Type	e: MINIBUS	10)	1 X 15 (SEATED) + 0 (STANDING)	
11)	Region: UTI	HUNGULU			
12.1	PROCEE R102, TU TURN RI	D WITH R102 UNTIL REACHING RN RIGHT WITH R74 AND TURN GHT TO BALCOMB ROAD, TURN	GINGINDLOVU, I LEFT TO KING I RIGHT AGAIN I	NGENI ALONG TANNER ROAD INTO AND , TURN LEFT INTO R66 AND TURN RIGHT TO G SHAKA ROAD, TURN LEFT INTO LINK ROAD, INTO THE STANGER RANK. FROM STANGER R102 AND RETURN WITH THE SAME ROUTES.	
12.2	TURN IN SITHEBE TO MANI	TO R102 AND TURN INTO R66 AI AND PROCEED TO MANDINI. TI DINI TAXI RANK. FROM MANDINI	ND TURN RIGHT URN INTO WHIT I TAXI RANK TUI	IN EMPANGENI TO AND ALONG TANNER ROAD IT TO JOIN R102 AGAIN TURN RIGHT INTO TE STREET PASS SUNDUMBILI AND PROCEED IRN RIGHT TO JOIN WHITE STREET AND TURN TURN ALONG THE SAME ROUTE TO B-RANK.	
12.3	ROAD AN		FT AT R66 AND	RANK IN EMPANGENI TO AND ALONG TANNER) TURN RIGHT TO R102 AGAIN AND TURN RIGHT E ROUTE TO B-RANK.	
12.4	ROAD AN		ZANÉ ROAD, TU	K IN EMPANGENI TURN LEFT INTO TANNER URN RIGHT WITH INKANYAMBA ROAD TO ROUTES TO B-RANK.	
12.5	PROCEE	D LEFT TO JOIN R34 TO CENTR	AL PARK,LOFTH	NI TURN RIGHT TO JOIN TANNER ROAD AND HEIM AND TURN RIGHT AT THE ROBOT,THEN ID RETURN ALONG THE SAME ROUTE TO B-	
12.6	ROAD AN	ND PROCEED AND TURN LEFT T JTH AND TURN RIGHT TO R615 ⁻	O JOIN R34 AT TO MTUBA, TUR	ANK IN EMPANGENI, TURN RIGHT TO TANNER THE ROBOT, TURN RIGHT R102, JOIN N2 FROM RN RIGHT TO INKOSI MTUBATUBA ROAD AND LONG THE SAME ROUTE TO B-RANK.	
12.7	LEFT TO HLUHLU\	JOIN R34 AT ROBOT, TURN RIG	SHT TO R102, JC O MBAZWANA A	NK IN EMPANGENI TURN TO TANNER ROAD ANI OIN N2 FROM SOUTH AND PROCEED TO AND TURN RIGHT TO MBAZWANA TAXI RANK)
12.8	AND PRO	OCEED AND TURN LEFT TO JOIN	R34 AT THE R	(IN EMPANGENI TURN RIGHT TO TANNER ROAD ROBOT TURN RIGHT TO R102, JOIN N2 FROM THI ETURN ALONG THE SAME ROUTE TO B-RANK.	
12.9	ROAD AND FOL	ND PROCEED AND TURN LEFT T LOW N2 FROM THE SOUTH AND	O JOIN R34 AT O PROCEED TO	IK IN EMPANGENI TURN RIGHT TO TANNER THE ROBOT, TURN RIGHT TO R102 PROCEED OGOGELA, TURN AROUND AND PROCEED RANK, RETURN ALONG THE SAME ROUTE TO B-	
12.1	ROAD AN	ND PROCEED AND TURN LEFT T	O JOIN R34 AT	IN EMPANGENI TURN RIGHT TO JOIN TANNER THE ROBOT TURN RIGHT AND JOIN N2 NORTH &A TAXI RANK, AND RETURN WITH THE SAME	
12.1	PROCEE N2 NORT PROCEE	D AND TURN LEFT TO JOIN R34 H, AT NKADIBE TURN LEFT AND D ALONG R66 TO ULUNDI AND	AT THE ROBOT D JOIN R618 THE TURN LEFT TO	NGENI TURN RIGHT TO TANNER ROAD AND ITS TURN RIGHT JOIN R102 PROCEED AND JOIN IROUGH HLABISA STRAIGHT TO NONGOMA, JOIN R34, PROCEED THROUGH MELMOTH AND ROCEED TO B-RANK TAXI RANK.	



LGKZNG06-2017-MAY

REGION: ALL

- 12.12 FROM B-RANK TO RICHARDS BAY CBD FROM B-RANK IN EMPANGENI TURN RIGHT AND PROCEED TO AND ALONG TANNER ROAD STRAIGHT TO R34, TURN RIGHT INTO R34 AND PROCEED, TURN LEFT TO ALUMINA ALLEE PASS ALTON CAFÉ AND COME BACK JOINING BULLION BOULEVARD STRAIGHT AND TURN LEFT TO GO TOWARDS THE NORTH, AND RETURN ALONG BULLION BOULEVARD TO R34 AND PROCEED WITH THE SAME ROUTES TO B-RANK
- 12.13 FROM B-RANK TO RICHARDSBAY MEERENSEE FROM B-RANK TAXI RANK IN EMPANGENI TURN RIGHT TO JOIN TANNER ROAD AND TURN RIGHT TO R34 STRAIGHT TO RICHARDS BAY TAXI RANK AND RETURN ALONG R34, PASS ALKANSTRAND BEACH AND ALBORETUM AND PROCEED STRAIGHT TO B-RANK AT EMPANGENI ALONG THE SAME ROUTE.
- 12.14 B-RANK TO MANGUZA

FROM B-RANK TAXI RANK IN EMPANGENI TURN RIGHT TO JOIN TANNER ROAD AND PROCEED AND TURN LEFT TO JOIN R34 AT THE ROBOT, TURN RIGHT TO JOIN R102 PROCEED STRAIGHT AND JOIN THE N2 FROM THE SOUTH PROCEED ALONG N2 AND TURN RIGHT TO JOIN P522/1 TO BHAMBANANA, TURN RIGHT TO JOIN P522/2 TO PHELANDABA ON THE CHELE TO JOIN R22 FROM MBAZWANA AND PROCEED ALONG R22 TO MANGUZA TAXI RANK WE RETURN WITH R22 VIA MBAZWANA, HLUHLUWE AND JOIN N2 STRAIGHT WITH THE SAME ROUTE.

12.15 CONDITIONS

- 1. PASSENGERS MAY BE PICKED UP AND OR SET DOWN ON, ONLY AT DESIGNATED TAXI RANK OR TAXI STOPS WHICH SHALL EXCLUDE BUS STOPS
- 2. ON THE INBOUND TRIP TO DURBAN, NO PASSENGERS MAY BE PICKED UP EN ROUTE FROM THE N2, UNTIL REACHING THE DURBAN TAXI RANK
- 3. ON THE RETURN TRIP TO B-RANK EMPANGENI, NO PASSENGERS MAY BE SET DOWN UNTIL LEAVING THE N2
- 4. ENTRY OR RANKING ON PRIVATE PROPERTY IS NOT PERMITTED WITHOUT WRITTEN PERMISSION OF THE LANDLORD, A COPY OF WHICH MUST BE SUPPLIED TO THE BOARD
- 5. WITHOUT HAVING ENTERED INTO AN AGREEMENT WITH OTHER OPERATORS ON A COMMON ROUTE, AS CONTEMPLATED BY SECTION 88(2)(B) OF ACT 22 OF 2000, THE PICKING UP OR SETTING DOWN OF PASSENGERS ON SUCH ROUTE IS NOT PERMITTED, A COPY OF SUCH AGREEMENT MUST BE SUPPLIED TO THE BOARD.
- 6. AT RANKS, WHETHER ON -STREET OR OFF STREET, ONLY THE TAXIS THAT CAN BE ACCOMMODATED IN THE DEMARCATED AREA MAY OCCUPY THE RANK, EXCESS VEHICLES MUST HOLD ELSEWHERE AT DESIGNATED HOLDING AREAS
- 12.16 FROM B-RANK TAXI ASSOCIATION TAXI RANK TO POINTS WITHIN KWAZULU-NATAL
- 12.17 FROM B-RANK IN EMPANGENI ALONG TANNER ROAD, TURN RIGHT INTO R102, AT MTUNZINI GARAGE TURN LEFT INTO ROAD 297 AND TURN RIGHT INTO AND PROCEED WITH N2 TO JOIN M4 BALLITO OR MOUNT EDGECOMBE ON RAMP AND PROCEED TO DURBAN TURN RIGHT INTO ARGYLE ROAD AND TURN LEFT TO UMGENI ROAD (R102), TURN RIGHT INTO LEOPOLD STREET AND PROCEED TO WARWICK AVENUE AND OFF-LOAD, PROCEED WITH WARWICK AVENUE, RIGHT INTO ALICE STREET, TURN LEFT INTO OSBORNE ROAD O RANK 35 RETURN FROM OSBORNE ROAD RANK AND TURN RIGHT FIRST AVENUE AND PROCEED WITH RIGHT HAND SIDE INTO STANFORD HILL ROAD, TURN RIGHT TO ARGYLE ROAD AND PROCEED, TURN LEFT AND JOIN M4 THEN LEFT M4 TO JOIN N2 AND RETURN TO BRANK ALONG THE SAME ROUTES.
- 12.18 B-RANK TO MANGUZA.

FROM B-RANK TAXI RANK IN EMPANGENI TURN RIGHT TO JOIN TANNER ROAD AND PROCEED AND TURN LEFT TO JOIN R34 AT THE ROBOT, TURN RIGHT TO JOIN R102 PROCEED STRAIGHT AND JOIN THE N2 FROM THE SOUTH PROCEED ALONG N2 AND TURN RIGHT TO JOIN P522/1 TO BHAMBANANA, TURN RIGHT TO JOIN P522/2 TO PHELANDABA ON THE CHELE TO JOIN R22 FROM MBAZWANA AND PROCEED ALONG R22 TO MANGUZA TAXI RANK WE RETURN WITH R22 VIA MBAZWANA, HLUHLUWE AND JOIN N2 STRAIGHT WITH THE SAME ROUTE.



LGKZNG06-2017-MAY

REGION: ALL

1)	Application Number: APP0088443	2)	Gazette Number: LGKZNG06-2017-MAY
3)	Applicant: MI NXUMALO ID NO. 5908125779081 Association: B-RANK TAXI ASSOCIATION	4)	Applicant Address: P.O. BOX 66 NKWALINI EMPANGENI 3880
5)	Existing Licence Holder: NOT APPLICABLE ID NO. NOT APPLICABLE	6)	Existing Licence Holder Address: NOT APPLICABLE
7)	Type of application: NEW OPERATING LICENCE	8)	Operating Licence Number: NOTAVAILABLE
9)	Vehicle Type: MINIBUS	10)	1 X 15 (SEATED) + 0 (STANDING)
11)	Region: UTHUNGULU		
12.1	FROM B-RANK TO MANDINI: FROM B-RANK TAXI RA TURN INTO R102 AND TURN INTO R66 AND TURN RI SITHEBE AND PROCEED TO MANDINI. TURN INTO W TO MANDINI TAXI RANK. FROM MANDINI TAXI RANK LEFT INTO R258 TO R102, TURN LEFT AT R102 AND	GHT /HITE TURN RETU	TO JOIN R102 AGAIN TURN RIGHT INTO STREET PASS SUNDUMBILI AND PROCEED I RIGHT TO JOIN WHITE STREET AND TURN RN ALONG THE SAME ROUTE TO B-RANK.
12.2	FROM B-RANK TO GINGINDLOVU :FROM B-RANK TA ROAD AND PROCEED TO R102 TURN LEFT AT R66 A TO GINGINDLOVU TAXI RANK RETURN WITH THE SA	ND T	JRN RIGHT TO R102 AGAIN AND TURN RIGHT
12.3	FROM B-RANK TO STANGER: FROM B-RANK IN EMF PROCEED WITH R102 UNTIL REACHING GINGINDLO R102, TURN RIGHT WITH R74 AND TURN LEFT TO KI TURN RIGHT TO BALCOMB ROAD, TURN RIGHT AGA TURN LEFT TO BALCOMB ROAD AND TURN RIGHT T	VU, T NG SI NN IN	URN LEFT INTO R66 AND TURN RIGHT TO HAKA ROAD, TURN LEFT INTO LINK ROAD, TO THE STANGER RANK. FROM STANGER
12.4	FROM B-RANK TO MHLATHUZE VILLAGE FROM B-R. ROAD AND PROCEED TO JOIN NGWELEZANE ROAD MHLATHUZE VILLAGE, AND RETURN WITH THE SAM	, TUR	N RIGHT WITH INKANYAMBA ROAD TO
12.5	FROM B-RANK TO LOT 63 FROM B-RANK AT EMPANI PROCEED LEFT TO JOIN R34 TO CENTRAL PARK,LO LEFT TO R34 TO A-RANK AND PROCEED TO LOT 63 RANK.	FTHE	IM AND TURN RIGHT AT THE ROBOT,THEN
12.6	FROM B-RANK TO MTUBATUBA: FROM B-RANK TAXI ROAD AND PROCEED AND TURN LEFT TO JOIN R34 THE SOUTH AND TURN RIGHT TO R615 TO MTUBA, PROCEED TO MTUBATUBA TAXI RANK AND RETURN	AT TI TURN	HE ROBOT, TURN RIGHT R102, JOIN N2 FROM RIGHT TO INKOSI MTUBATUBA ROAD AND
12.7	FROM B-RANK TO MBAZWANA: FROM B-RANK TAXI LEFT TO JOIN R34 AT ROBOT, TURN RIGHT TO R102 HLUHLUWE OFF-RAMP AND JOIN R22 TO MBAZWAN RETURN ALONG THE SAME ROUTE TO B-RANK.	, JOIN	N2 FROM SOUTH AND PROCEED TO
12.8	FROM B-RANK TO MKHUZE: FROM B-RANK TAXI RA AND PROCEED AND TURN LEFT TO JOIN R34 AT TH SOUTH AND PROCEED TO MKHUZE TAXI RANK AND	E RO	BOT TURN RIGHT TO R102, JOIN N2 FROM THE
12.9	FROM B-RANK TO PONGOLA :FROM B-RANK TAXI R ROAD AND PROCEED AND TURN LEFT TO JOIN R34 AND FOLLOW N2 FROM THE SOUTH AND PROCEED ALONG THE N2, RIGHT INTO R29 TO PHONGOLA TAX RANK.	AT TH	HE ROBOT, TURN RIGHT TO R102 PROCEED OGELA, TURN AROUND AND PROCEED
12.10	PROM B-RANK TO HLABISA FROM B-RANK TAXI RAI ROAD AND PROCEED AND TURN LEFT TO JOIN R34 AND TURN LEFT AT NKOBIDE TO JOIN R618 TO HLAI ROUTE.	AT TH	HE ROBOT TURN RIGHT AND JOIN N2 NORTH



LGKZNG06-2017-MAY

REGION: ALL

- 12.11 FROM B-RANK TO NONGOMA: FROM B-RANK IN EMPANGENI TURN RIGHT TO TANNER ROAD AND PROCEED AND TURN LEFT TO JOIN R34 AT THE ROBOTS TURN RIGHT JOIN R102 PROCEED AND JOIN N2 NORTH, AT NKADIBE TURN LEFT AND JOIN R618 THROUGH HLABISA STRAIGHT TO NONGOMA, PROCEED ALONG R66 TO ULUNDI AND TURN LEFT TO JOIN R34, PROCEED THROUGH MELMOTH AND TURN LEFT AT NKWALINE CONTINUE WITH R34 AND PROCEED TO B-RANK TAXI RANK.
- 12.12 FROM B-RANK TO RICHARDS BAY CBD FROM B-RANK IN EMPANGENI TURN RIGHT AND PROCEED TO AND ALONG TANNER ROAD STRAIGHT TO R34, TURN RIGHT INTO R34 AND PROCEED, TURN LEFT TO ALUMINA ALLEE PASS ALTON CAFÉ AND COME BACK JOINING BULLION BOULEVARD STRAIGHT AND TURN LEFT TO GO TOWARDS THE NORTH, AND RETURN ALONG BULLION BOULEVARD TO R34 AND PROCEED WITH THE SAME ROUTES TO B-RANK
- 12.13 FROM B-RANK TO RICHARDSBAY MEERENSEE FROM B-RANK TAXI RANK IN EMPANGENI TURN RIGHT TO JOIN TANNER ROAD AND TURN RIGHT TO R34 STRAIGHT TO RICHARDS BAY TAXI RANK AND RETURN ALONG R34, PASS ALKANSTRAND BEACH AND ALBORETUM AND PROCEED STRAIGHT TO B-RANK AT EMPANGENI ALONG THE SAME ROUTE.
- 12.14 B-RANK TO MANGUZA.

FROM B-RANK TAXI RANK IN EMPANGENI TURN RIGHT TO JOIN TANNER ROAD AND PROCEED AND TURN LEFT TO JOIN R34 AT THE ROBOT, TURN RIGHT TO JOIN R102 PROCEED STRAIGHT AND JOIN THE N2 FROM THE SOUTH PROCEED ALONG N2 AND TURN RIGHT TO JOIN P522/1 TO BHAMBANANA, TURN RIGHT TO JOIN P522/2 TO PHELANDABA ON THE CHELE TO JOIN R22 FROM MBAZWANA AND PROCEED ALONG R22 TO MANGUZA TAXI RANK WE RETURN WITH R22 VIA MBAZWANA, HLUHLUWE AND JOIN N2 STRAIGHT WITH THE SAME ROUTE.

- 12.15 CONDITIONS
 - 1. PASSENGERS MAY BE PICKED UP AND OR SET DOWN ON, ONLY AT DESIGNATED TAXI RANK OR TAXI STOPS WHICH SHALL EXCLUDE BUS STOPS
 - ON THE INBOUND TRIP TO DURBAN, NO PASSENGERS MAY BE PICKED UP EN ROUTE FROM THE N2, UNTIL REACHING THE DURBAN TAXI RANK
 - 3. ON THE RETURN TRIP TO B-RANK EMPANGENI, NO PASSENGERS MAY BE SET DOWN UNTIL LEAVING THE N2
 - 4. ENTRY OR RANKING ON PRIVATE PROPERTY IS NOT PERMITTED WITHOUT WRITTEN PERMISSION OF THE LANDLORD, A COPY OF WHICH MUST BE SUPPLIED TO THE BOARD
 - 5. WITHOUT HAVING ENTERED INTO AN AGREEMENT WITH OTHER OPERATORS ON A COMMON ROUTE, AS CONTEMPLATED BY SECTION 88(2)(B) OF ACT 22 OF 2000, THE PICKING UP OR SETTING DOWN OF PASSENGERS ON SUCH ROUTE IS NOT PERMITTED, A COPY OF SUCH AGREEMENT MUST BE SUPPLIED TO THE BOARD.
 - 6. AT RANKS, WHETHER ON -STREET OR OFF STREET, ONLY THE TAXIS THAT CAN BE ACCOMMODATED IN THE DEMARCATED AREA MAY OCCUPY THE RANK, EXCESS VEHICLES MUST HOLD ELSEWHERE AT DESIGNATED HOLDING AREAS
- 12.16 FROM B-RANK TAXI ASSOCIATION TAXI RANK TO POINTS WITHIN KWAZULU-NATAL
- 12.17 FROM B-RANK IN EMPANGENI ALONG TANNER ROAD, TURN RIGHT INTO R102, AT MTUNZINI GARAGE TURN LEFT INTO ROAD 297 AND TURN RIGHT INTO AND PROCEED WITH N2 TO JOIN M4 BALLITO OR MOUNT EDGECOMBE ON RAMP AND PROCEED TO DURBAN TURN RIGHT INTO ARGYLE ROAD AND TURN LEFT TO UMGENI ROAD (R102), TURN RIGHT INTO LEOPOLD STREET AND PROCEED TO WARWICK AVENUE AND OFF-LOAD, PROCEED WITH WARWICK AVENUE, RIGHT INTO ALICE STREET, TURN LEFT INTO OSBORNE ROAD O RANK 35 RETURN FROM OSBORNE ROAD RANK AND TURN RIGHT FIRST AVENUE AND PROCEED WITH RIGHT HAND SIDE INTO STANFORD HILL ROAD, TURN RIGHT TO ARGYLE ROAD AND PROCEED, TURN LEFT AND JOIN M4 THEN LEFT M4 TO JOIN N2 AND RETURN TO BRANK ALONG THE SAME ROUTES.
- 12.18 B-RANK TO MANGUZA

FROM B-RANK TAXI RANK IN EMPANGENI TURN RIGHT TO JOIN TANNER ROAD AND PROCEED AND TURN LEFT TO JOIN R34 AT THE ROBOT, TURN RIGHT TO JOIN R102 PROCEED STRAIGHT AND JOIN THE N2 FROM THE SOUTH PROCEED ALONG N2 AND TURN RIGHT TO JOIN P522/1 TO BHAMBANANA, TURN RIGHT TO JOIN P522/2 TO PHELANDABA ON THE CHELE TO JOIN R22 FROM MBAZWANA AND PROCEED ALONG R22 TO MANGUZA TAXI RANK WE RETURN WITH R22 VIA MBAZWANA, HLUHLUWE AND JOIN N2 STRAIGHT WITH THE SAME ROUTE.



LGKZNG06-2017-MAY

REGION: ALL

			REGION: ALL
1)	Application Number: APP0088455	2)	Gazette Number: LGKZNG06-2017-MAY
3)	Applicant: MM SIBISI ID NO. 4207275242086 Association: B-RANK TAXI ASSOCIATION	4)	Applicant Address: P.O. BOX 103 UMHLATHUZE EMPANGENI KWA-ZULU NATAL 3880
5)	Existing Licence Holder: NOT APPLICABLE ID NO. NOT APPLICABLE	6)	Existing Licence Holder Address: NOT APPLICABLE
7)	Type of application: NEW OPERATING LICENCE	8)	Operating Licence Number: NOTAVAILABLE
9)	Vehicle Type: MINIBUS	10)	1 X 15 (SEATED) + 0 (STANDING)
11)	Region: UTHUNGULU		
12.1	FROM B-RANK TO STANGER: FROM B-RANK IN EMF PROCEED WITH R102 UNTIL REACHING GINGINDLO R102, TURN RIGHT WITH R74 AND TURN LEFT TO KI TURN RIGHT TO BALCOMB ROAD, TURN RIGHT AGA TURN LEFT TO BALCOMB ROAD AND TURN RIGHT T	VU, TI NG SI IN IN	URN LEFT INTO R66 AND TURN RIGHT TO HAKA ROAD, TURN LEFT INTO LINK ROAD, TO THE STANGER RANK. FROM STANGER
12.2	FROM B-RANK TO MANDINI: FROM B-RANK TAXI RA TURN INTO R102 AND TURN INTO R66 AND TURN RI SITHEBE AND PROCEED TO MANDINI. TURN INTO W TO MANDINI TAXI RANK. FROM MANDINI TAXI RANK LEFT INTO R258 TO R102, TURN LEFT AT R102 AND	GHT 1 HITE TURN	TO JOIN R102 AGAIN TURN RIGHT INTO STREET PASS SUNDUMBILI AND PROCEED I RIGHT TO JOIN WHITE STREET AND TURN
12.3	FROM B-RANK TO GINGINDLOVU :FROM B-RANK TA ROAD AND PROCEED TO R102 TURN LEFT AT R66 A TO GINGINDLOVU TAXI RANK RETURN WITH THE SA	ND TU	URN RIGHT TO R102 AGAIN AND TURN RIGHT
12.4	FROM B-RANK TO MHLATHUZE VILLAGE FROM B-R. ROAD AND PROCEED TO JOIN NGWELEZANE ROAD MHLATHUZE VILLAGE, AND RETURN WITH THE SAM	, TUR	N RIGHT WITH INKANYAMBA ROAD TO
12.5	FROM B-RANK TO LOT 63 FROM B-RANK AT EMPANI PROCEED LEFT TO JOIN R34 TO CENTRAL PARK,LO LEFT TO R34 TO A-RANK AND PROCEED TO LOT 63 RANK.	FTHE	IM AND TURN RIGHT AT THE ROBOT,THEN
12.6	FROM B-RANK TO MTUBATUBA: FROM B-RANK TAXI ROAD AND PROCEED AND TURN LEFT TO JOIN R34 THE SOUTH AND TURN RIGHT TO R615 TO MTUBA, PROCEED TO MTUBATUBA TAXI RANK AND RETURN	AT TH	HE ROBOT, TURN RIGHT R102, JOIN N2 FROM RIGHT TO INKOSI MTUBATUBA ROAD AND
12.7	FROM B-RANK TO MBAZWANA: FROM B-RANK TAXI LEFT TO JOIN R34 AT ROBOT, TURN RIGHT TO R102 HLUHLUWE OFF-RAMP AND JOIN R22 TO MBAZWAN RETURN ALONG THE SAME ROUTE TO B-RANK.	, JOIN	N N2 FROM SOUTH AND PROCEED TO
12.8	FROM B-RANK TO MKHUZE: FROM B-RANK TAXI RA AND PROCEED AND TURN LEFT TO JOIN R34 AT TH SOUTH AND PROCEED TO MKHUZE TAXI RANK AND	E ROE	BOT TURN RIGHT TO R102, JOIN N2 FROM THE
12.9	FROM B-RANK TO PONGOLA :FROM B-RANK TAXI R ROAD AND PROCEED AND TURN LEFT TO JOIN R34 AND FOLLOW N2 FROM THE SOUTH AND PROCEED ALONG THE N2, RIGHT INTO R29 TO PHONGOLA TAX RANK.	AT TH	HE ROBOT, TURN RIGHT TO R102 PROCEED OGELA, TURN AROUND AND PROCEED
12.1	FROM B-RANK TO HLABISA FROM B-RANK TAXI RAI ROAD AND PROCEED AND TURN LEFT TO JOIN R34 AND TURN LEFT AT NKOBIDE TO JOIN R618 TO HLAI ROUTE.	AT TH	HE ROBOT TURN RIGHT AND JOIN N2 NORTH



LGKZNG06-2017-MAY

REGION: ALL

- 12.11 FROM B-RANK TO NONGOMA: FROM B-RANK IN EMPANGENI TURN RIGHT TO TANNER ROAD AND PROCEED AND TURN LEFT TO JOIN R34 AT THE ROBOTS TURN RIGHT JOIN R102 PROCEED AND JOIN N2 NORTH, AT NKADIBE TURN LEFT AND JOIN R618 THROUGH HLABISA STRAIGHT TO NONGOMA, PROCEED ALONG R66 TO ULUNDI AND TURN LEFT TO JOIN R34, PROCEED THROUGH MELMOTH AND TURN LEFT AT NKWALINE CONTINUE WITH R34 AND PROCEED TO B-RANK TAXI RANK.
- 12.12 FROM B-RANK TO RICHARDS BAY CBD FROM B-RANK IN EMPANGENI TURN RIGHT AND PROCEED TO AND ALONG TANNER ROAD STRAIGHT TO R34, TURN RIGHT INTO R34 AND PROCEED, TURN LEFT TO ALUMINA ALLEE PASS ALTON CAFÉ AND COME BACK JOINING BULLION BOULEVARD STRAIGHT AND TURN LEFT TO GO TOWARDS THE NORTH, AND RETURN ALONG BULLION BOULEVARD TO R34 AND PROCEED WITH THE SAME ROUTES TO B-RANK
- 12.13 FROM B-RANK TO RICHARDSBAY MEERENSEE FROM B-RANK TAXI RANK IN EMPANGENI TURN RIGHT TO JOIN TANNER ROAD AND TURN RIGHT TO R34 STRAIGHT TO RICHARDS BAY TAXI RANK AND RETURN ALONG R34, PASS ALKANSTRAND BEACH AND ALBORETUM AND PROCEED STRAIGHT TO B-RANK AT EMPANGENI ALONG THE SAME ROUTE.
- 12.14 B-RANK TO MANGUZA.

FROM B-RANK TAXI RANK IN EMPANGENI TURN RIGHT TO JOIN TANNER ROAD AND PROCEED AND TURN LEFT TO JOIN R34 AT THE ROBOT, TURN RIGHT TO JOIN R102 PROCEED STRAIGHT AND JOIN THE N2 FROM THE SOUTH PROCEED ALONG N2 AND TURN RIGHT TO JOIN P522/1 TO BHAMBANANA, TURN RIGHT TO JOIN P522/2 TO PHELANDABA ON THE CHELE TO JOIN R22 FROM MBAZWANA AND PROCEED ALONG R22 TO MANGUZA TAXI RANK WE RETURN WITH R22 VIA MBAZWANA, HLUHLUWE AND JOIN N2 STRAIGHT WITH THE SAME ROUTE.

12.15 CONDITIONS

- 1. PASSENGERS MAY BE PICKED UP AND OR SET DOWN ON, ONLY AT DESIGNATED TAXI RANK OR TAXI STOPS WHICH SHALL EXCLUDE BUS STOPS
- ON THE INBOUND TRIP TO DURBAN, NO PASSENGERS MAY BE PICKED UP EN ROUTE FROM THE N2, UNTIL REACHING THE DURBAN TAXI RANK
- 3. ON THE RETURN TRIP TO B-RANK EMPANGENI, NO PASSENGERS MAY BE SET DOWN UNTIL LEAVING THE N2
- 4. ENTRY OR RANKING ON PRIVATE PROPERTY IS NOT PERMITTED WITHOUT WRITTEN PERMISSION OF THE LANDLORD, A COPY OF WHICH MUST BE SUPPLIED TO THE BOARD
- 5. WITHOUT HAVING ENTERED INTO AN AGREEMENT WITH OTHER OPERATORS ON A COMMON ROUTE, AS CONTEMPLATED BY SECTION 88(2)(B) OF ACT 22 OF 2000, THE PICKING UP OR SETTING DOWN OF PASSENGERS ON SUCH ROUTE IS NOT PERMITTED, A COPY OF SUCH AGREEMENT MUST BE SUPPLIED TO THE BOARD.
- 6. AT RANKS, WHETHER ON -STREET OR OFF STREET, ONLY THE TAXIS THAT CAN BE ACCOMMODATED IN THE DEMARCATED AREA MAY OCCUPY THE RANK, EXCESS VEHICLES MUST HOLD ELSEWHERE AT DESIGNATED HOLDING AREAS

2)

4)



GAZETTE

LGKZNG06-2017-MAY

REGION: ALL Gazette Number: LGKZNG06-2017-MAY

Application Number: APP0088459

Applicant: SHINE THE WAY 729 CC ID NO. 200511639923

Association: UMLAZI NORTH TAXI OWNERS

ASSOCIATION

5) Existing Licence Holder: NOT APPLICABLE

ID NO. NOT APPLICABLE

4031 **Existing Licence Holder Address:**

100 MANGOSUTHU HIGHWAY

NOT APPLICABLE

KWA-ZULU NATAL

Applicant Address:

UMI AZI

7) Type of application: NEW OPERATING LICENCE

8) **Operating Licence Number:**

LGKZN1203000585

9) Vehicle Type: MINIBUS

10) 1 X 15 (SEATED) + 0 (STANDING)

11) Region: NINGIZMU 2

- 12.1 FROM APPROVED TAXI RANK UMLAZI STATION NORTH SIDE ALONG SOKESIMBONE ROAD, TURN LEFT INTO KING DINGANE LEFT INTO SIBUSISO MDAKANE ROAD BECOMING ROAD R1902, PICK AND 'DROP, TURN LEFT INTO PRINCE MCWAYIZENI AND TURN LEFT INTO ISIPINGO OLD MAIN ROAD LEFT TO APPROVED TAXI RANK AT ALEXANDRA ROAD, LEFT INTO CHURCH LANE, TURN RIGHT INTO NWABI ROAD BACK TO ISIPINGO OLD MAIN ROAD AND PROCEED TO UMLAZI TAXI RANK ALONG THE SAME ROUTE IN REVERSE
- 12.2 CONDITIONS 1. ALL PASSENGERS WILL BE PICKED UP AND DROPPED OFF IN AREAS DESIGNATED BY THE MUNICIPALITY FOR SUCH PURPOSES2. NO PICK UP OF PASSENGERS WILL BE EFFECTED IN AREAS WHICH DO NOT FALL UNDER THE JURISDICTION OF THE ASSOCIATION SAVE PASSENGERS WHO ARE BEING CONVEYED DIRECTLY TO THE STARTING POINT3. ENTRY OR RANKING ON PRIVATE PROPERTY IS NOT PERMITTED WITHOUT THE WRITTEN PERMISSION OF THE LANDLORD, A COPY OF WHICH MUST BE SUPPLIED TO THE BOARD.4. WITHOUT HAVING ENTERED INTO AN AGREEMENT WITH OTHER OPERATORS ON A COMMON ROUTE AS CONTEMPLATED SECTION 88(2)(B) OF ACT 22 OF 2000, THE PICKING UP OR SETTING DOWN OF PASSENGERS ON SUCH ROUTE IS NÒT PÉRMITTED. A COPY OF SUCH AGREEMENT MUST BE SUPPLIED TO THE BOARD.5. AT RANKS, WHETHER ON STREET OR OFF STREET, ONLY THE TAXIS THAT CAN BE ACCOMMODATED IN THE DEMARCATED AREA MAY OCCUPY THE RANK. EXCESS VEHICLES MUST HOLD ELSEWHERE.6. NO PICKING UP OR SETTING DOWN DOWN OF PASSENGERS PERMITTED ON ROUTE 5 ALONG THE WESTERN FREEWAY (N3) AND THE M13 FITHER WAY
- 123 FROM APPROVED TAXI RANK UMLAZI STATION NORTH SIDE INTO SOKESIMBONE ROAD LEFT INTO KING DINGANE BORABORA TURN AROUND TO KING DINGANE, LEFT INTO SIBUSISO MDAKANE ROAD R1902 PICK N' DROP LEFT INTO MANGOSUTHU HIGH WAY PICK 'N DROP LEFT INTO PRINCE MSHIYENI MEMORIAL HOSPITAL, BACK TO MANGOSUTHU HIGHWAY, LEFT INTO R102, RIGHT INTO M4, LEFT INTO MOORE ROAD RIGHT INTO WARWICK AVENUE, TURN RIGHT TO WEST STREET DROP PASSENGERS ALONG WEST STREET RIGHT INTO POINT ROAD RIGHT INTO FISHER STREET, RIGHT INTO SHEPSTONE STREET, LEFT INTO PINE STREET, RIGHT INTO FIELD STREET, LEFT INTO QUEEN STREET TAXI RANK AND PROCEED TO QUEEN STREET RANK.

FROM QUEEN STREET. RIGHT INTO RUSSELL STREET. LEFT INTO LEOPOLD STREET. LEFT INTO MARKET ROAD, INTO THE SERVICE ROAD BEHIND THE ENGLISH MARKET, AND PROCEED TO THE TAXI RANK.

RETURN

FROM QUEEN STREET TAXI RANK, RIGHT INTO RUSSELL STREET, LEFT INTO LEOPOLD STREET, LEFT INTO MARKET ROAD, INTO WILLIAMS ROAD, LEFT INTO MOORE ROAD, INTO INKOSI ALBERT LUTHULI FREEWAY (M4), AND PROCEED TO UMLAZI ALONG THE FORWARD ROUTE IN REVERSE.

FROM WARWICK AVENUE TAXI RANK, LEFT INTO WEST STREET, RIGHT INTO WILLIAMS ROAD, LEFT INTO MOORE ROAD, INTO INKOSI ALBERT LUTHULI FREEWAY (M4), AND PROCEED TO UMLAZI ALONG THE FORWARD ROUTE IN REVERSE NB:NO PICKING UP OF PASSENGERS IN THE CBD ON THE INWARD JOURNEY AND NO DROPPING OFF ON THE OUTWARD JOURNEY.



LGKZNG06-2017-MAY

REGION: ALL

12.4 FROM APPROVED TAXI RANK UMLAZI STATION NORTH SIDE SOKESIMBONE ROAD, LEFT INTO KING DINGANE, BORABORA TURN TO KING DINGANE INTO SIBUSISO MDAKANE ROAD BECOMING ROAD R1902, PICK 'N DROP, JOINING SOUTH COAST ROAD, EDWIN SWALES VC DRIVE, M7 RIGHT INTO SARNIA ROAD PASS ROSSBURGH, RIGHT TURN UMBILO ROAD RIGHT TURN GALE STREET TURN RIGHT INTO DALTON ROAD TO APPROVED TAXI STOP IN DALTON ROAD.

RETURN.

FROM DALTON ROAD, TURN RIGHT INTO WILLIAMS ROAD, INTO SYDNEY ROAD, INTO SARNIA, UMBILO ROAD, INTO EDWIN SWALES VC DRIVE (M7), RIGHT INTO SOUTH COAST ROAD, INTO MANGOSUTHU HIGHWAY (M30), RIGHT INTO ROAD 1902 INTO SIBUSISO MDAKANE AND PROCEED AS PER FORWARD ROUTE IN REVERSE TO UMLAZI TAXI RANK AT UMLAZI STATION NORTH SIDE.

- 12.5 FROM APPROVED TAXI RANK UMLAZI STATION NORTH SIDE SOKESIMBONE ROAD TURN LEFT KING DINGANE, BORABORA ROAD TURN AROUND BACK INTO KING DINGANE LEFT INTO SIBUSISO MDAKANE ROAD BECOMING ROAD R1902 PICK 'N DROP, TURN LEFT INTO PRINCE MCWAHYENZI AND TURN LEFT INTO ISIPINGO OLD MAIN ROAD, TURN RIGHT INTO RANA ROAD, TURN RIGHT INTO R102 TURN LEFT INTO PROSPECTION INDUSTRIAL AREA, PICK UP AND SET DOWN AND RETURN TO UMLAZI NORTH TAXI RANK ALONG THE SAME ROUTE IN REVERSE.
- FROM APPROVED TAXI RANK UMLAZI STATION NORTH SIDE SOKESIMBONE TURN LEFT KING DINGANE BORABORA TURN AROUND BACK TO KING DINGANE LEFT SIBUSISO MDAKANE ROAD BECOMING ROAD R1902 PICK 'N DROP TURN LEFT MANGOSUTHU HIGHWAY PICK 'N DROP PRINCE MSHIYENI MEMORIAL HOSPITAL TURN LEFT TO R102 UMBILO ROAD, BEREA ROAD AND PROCEED INTO AND ALONG THE WESTERN FREEWAY (N3) TURN LEFT INTO M13 AND TURN LEFT INTO RICHMOND ROAD, TURN RIGHT INTO ALEXANDRA ROAD, CLARK ROAD RIGHT INTO MOSS ROAD RIGHT INTO ALEXANDRA ROAD TO APPROVED TAXI STOP IN SWANFIELD ROAD, WESTMED, AND RETURN ALONG THE SAME ROUTE TO UMLAZI NORTH TAXI RANK IN REVERSE.



LGKZNG06-2017-MAY

	Province of KwaZulu-Natal		REGION: ALL
1)	Application Number: APP0088462	2)	Gazette Number: LGKZNG06-2017-MAY
3)	Applicant: BV KOMO ID NO. 4403050442088 Association: B-RANK TAXI ASSOCIATION	4)	Applicant Address: P O BOX 81236 EMPANGENI
			3880
5)	Existing Licence Holder: NOT APPLICABLE ID NO. NOT APPLICABLE	6)	Existing Licence Holder Address: NOT APPLICABLE
7)	Type of application: NEW OPERATING LICENCE	8)	Operating Licence Number: NOTAVAILABLE
9)	Vehicle Type: MINIBUS	10)	1 X 15 (SEATED) + 0 (STANDING)
11)	Region: UTHUNGULU		
12.1	FROM B-RANK TO MBAZWANA: FROM B-RANK TAXI LEFT TO JOIN R34 AT ROBOT, TURN RIGHT TO R102 HLUHLUWE OFF-RAMP AND JOIN R22 TO MBAZWAN RETURN ALONG THE SAME ROUTE TO B-RANK.	2, JOIN	N N2 FROM SOUTH AND PROCEED TO
12.2	FROM B-RANK TO GINGINDLOVU :FROM B-RANK TO ROAD AND PROCEED TO R102 TURN LEFT AT R66 ATO GINGINDLOVU TAXI RANK RETURN WITH THE S	AND T	URN RIGHT TO R102 AGAIN AND TURN RIGHT
12.3	FROM B-RANK TO MHLATHUZE VILLAGE FROM B-R ROAD AND PROCEED TO JOIN NGWELEZANE ROAD MHLATHUZE VILLAGE, AND RETURN WITH THE SAM), TUR	N RIGHT WITH INKANYAMBA ROAD TO
12.4	CONDITIONS 1. PASSENGERS MAY BE PICKED UP AND OR SET DESTRUCTIONS 1. PASSENGERS MAY BE PICKED UP AND OR SET DESTRUCTIONS 2. ON THE INBOUND TRIP TO DURBAN, NO PASSEN UNTIL REACHING THE DURBAN TAXI RANK 3. ON THE RETURN TRIP TO B-RANK EMPANGENI, NO LEAVING THE LANDLORD, A COPY OF WHICH MUST BE SED. 5. WITHOUT HAVING ENTERED INTO AN AGREEMEN ROUTE, AS CONTEMPLATED BY SECTION 88(2)(B) COUNTY OF PASSENGERS ON SUCH ROUTE IS NOT BE SUPPLIED TO THE BOARD. 6. AT RANKS, WHETHER ON -STREET OR OFF - STRACCOMMODATED IN THE DEMARCATED AREA MAY HOLD ELSEWHERE AT DESIGNATED HOLDING AREA.	GERS NO PA NOT P UPPLI NT WIT DF AC PERMI REET, (SENGERS MAY BE SET DOWN UNTIL PERMITTED WITHOUT WRITTEN PERMISSION ED TO THE BOARD ITH OTHER OPERATORS ON A COMMON IT 22 OF 2000, THE PICKING UP OR SETTING ITTED, A COPY OF SUCH AGREEMENT MUST ONLY THE TAXIS THAT CAN BE
12.5	FROM B-RANK TO PONGOLA :FROM B-RANK TAXI F ROAD AND PROCEED AND TURN LEFT TO JOIN R34 AND FOLLOW N2 FROM THE SOUTH AND PROCEED ALONG THE N2, RIGHT INTO R29 TO PHONGOLA TA RANK.	AT TI TO G	HE ROBOT, TURN RIGHT TO R102 PROCEED GOGELA, TURN AROUND AND PROCEED
12.6	FROM B-RANK TO HLABISA FROM B-RANK TAXI RA ROAD AND PROCEED AND TURN LEFT TO JOIN R34 AND TURN LEFT AT NKOBIDE TO JOIN R618 TO HLA ROUTE.	AT TI	HE ROBOT TURN RIGHT AND JOIN N2 NORTH
12.7	FROM B-RANK TO STANGER: FROM B-RANK IN EMI PROCEED WITH R102 UNTIL REACHING GINGINDLO R102, TURN RIGHT WITH R74 AND TURN LEFT TO K TURN RIGHT TO BALCOMB ROAD, TURN RIGHT AGA TURN LEFT TO BALCOMB ROAD AND TURN RIGHT	OVU, T ING SI AIN IN	URN LEFT INTO R66 AND TURN RIGHT TO HAKA ROAD, TURN LEFT INTO LINK ROAD, TO THE STANGER RANK. FROM STANGER
12.8	FROM B-RANK TO MANDINI: FROM B-RANK TAXI RATURN INTO R102 AND TURN INTO R66 AND TURN RITHEBE AND PROCEED TO MANDINI. TURN INTO WITH MANDINI TAXI RANK. FROM MANDINI TAXI RANK LEFT INTO R258 TO R102, TURN LEFT AT R102 AND	IGHT T VHITE (TURI	TO JOIN R102 AGAIN TURN RIGHT INTO STREET PASS SUNDUMBILI AND PROCEED N RIGHT TO JOIN WHITE STREET AND TURN



LGKZNG06-2017-MAY

REGION: ALL

12.9	FROM B-RANK TO NONGOMA: FROM B-RANK IN EMPANGENI TURN RIGHT TO TANNER ROAD AND PROCEED AND TURN LEFT TO JOIN R34 AT THE ROBOTS TURN RIGHT JOIN R102 PROCEED AND JOIN N2 NORTH, AT NKADIBE TURN LEFT AND JOIN R618 THROUGH HLABISA STRAIGHT TO NONGOMA, PROCEED ALONG R66 TO ULUNDI AND TURN LEFT TO JOIN R34, PROCEED THROUGH MELMOTH AND TURN LEFT AT NKWALINE CONTINUE WITH R34 AND PROCEED TO B-RANK TAXI RANK.
12.10	B-RANK TO MANGUZA. FROM B-RANK TAXI RANK IN EMPANGENI TURN RIGHT TO JOIN TANNER ROAD AND PROCEED AND TURN LEFT TO JOIN R34 AT THE ROBOT, TURN RIGHT TO JOIN R102 PROCEED STRAIGHT AND JOIN THE N2 FROM THE SOUTH PROCEED ALONG N2 AND TURN RIGHT TO JOIN P522/1 TO BHAMBANANA, TURN RIGHT TO JOIN P522/2 TO PHELANDABA ON THE CHELE TO JOIN R22 FROM MBAZWANA AND
	PROCEED ALONG R22 TO MANGUZA TAXI RANK WE RETURN WITH R22 VIA MBAZWANA, HLUHLUWE AND JOIN N2 STRAIGHT WITH THE SAME ROUTE.
12.11	FROM B-RANK TO LOT 63 FROM B-RANK AT EMPANGENI TURN RIGHT TO JOIN TANNER ROAD AND PROCEED LEFT TO JOIN R34 TO CENTRAL PARK,LOFTHEIM AND TURN RIGHT AT THE ROBOT,THEN LEFT TO R34 TO A-RANK AND PROCEED TO LOT 63 AND RETURN ALONG THE SAME ROUTE TO B-RANK.
12.12	FROM B-RANK TO MTUBATUBA: FROM B-RANK TAXI RANK IN EMPANGENI, TURN RIGHT TO TANNER ROAD AND PROCEED AND TURN LEFT TO JOIN R34 AT THE ROBOT, TURN RIGHT R102, JOIN N2 FROM THE SOUTH AND TURN RIGHT TO R615 TO MTUBA, TURN RIGHT TO INKOSI MTUBATUBA ROAD AND PROCEED TO MTUBATUBA TAXI RANK AND RETURN ALONG THE SAME ROUTE TO B-RANK.
12.13	FROM B-RANK TO MKHUZE: FROM B-RANK TAXI RANK IN EMPANGENI TURN RIGHT TO TANNER ROAD AND PROCEED AND TURN LEFT TO JOIN R34 AT THE ROBOT TURN RIGHT TO R102, JOIN N2 FROM THE SOUTH AND PROCEED TO MKHUZE TAXI RANK AND RETURN ALONG THE SAME ROUTE TO B-RANK.
12.14	FROM B-RANK TAXI ASSOCIATION TAXI RANK TO POINTS WITHIN KWAZULU-NATAL
12.15	FROM B-RANK IN EMPANGENI ALONG TANNER ROAD, TURN RIGHT INTO R102, AT MTUNZINI GARAGE TURN LEFT INTO ROAD 297 AND TURN RIGHT INTO AND PROCEED WITH N2 TO JOIN M4 BALLITO OR MOUNT EDGECOMBE ON RAMP AND PROCEED TO DURBAN TURN RIGHT INTO ARGYLE ROAD AND TURN LEFT TO UMGENI ROAD (R102), TURN RIGHT INTO LEOPOLD STREET AND PROCEED TO WARWICK AVENUE AND OFF-LOAD, PROCEED WITH WARWICK AVENUE, RIGHT INTO ALICE STREET, TURN LEFT INTO OSBORNE ROAD O RANK 35 RETURN FROM OSBORNE ROAD RANK AND TURN RIGHT FIRST AVENUE AND PROCEED WITH RIGHT HAND SIDE INTO STANFORD HILL ROAD, TURN RIGHT TO ARGYLE ROAD AND PROCEED, TURN LEFT AND JOIN M4 THEN LEFT M4 TO JOIN N2 AND RETURN TO BRANK ALONG THE SAME ROUTES.
12.16	B-RANK TO MANGUZA.
	FROM B-RANK TAXI RANK IN EMPANGENI TURN RIGHT TO JOIN TANNER ROAD AND PROCEED AND TURN LEFT TO JOIN R34 AT THE ROBOT, TURN RIGHT TO JOIN R102 PROCEED STRAIGHT AND JOIN THE N2 FROM THE SOUTH PROCEED ALONG N2 AND TURN RIGHT TO JOIN P522/1 TO BHAMBANANA, TURN RIGHT TO JOIN P522/2 TO PHELANDABA ON THE CHELE TO JOIN R22 FROM MBAZWANA AND PROCEED ALONG R22 TO MANGUZA TAXI RANK WE RETURN WITH R22 VIA MBAZWANA, HLUHLUWE AND JOIN N2 STRAIGHT WITH THE SAME ROUTE.
12.17	FROM B-RANK TO RICHARDS BAY CBD FROM B-RANK IN EMPANGENI TURN RIGHT AND PROCEED TO AND ALONG TANNER ROAD STRAIGHT TO R34, TURN RIGHT INTO R34 AND PROCEED, TURN LEFT TO ALUMINA ALLEE PASS ALTON CAFÉ AND COME BACK JOINING BULLION BOULEVARD STRAIGHT AND TURN LEFT TO GO TOWARDS THE NORTH, AND RETURN ALONG BULLION BOULEVARD TO R34 AND PROCEED WITH THE SAME ROUTES TO B-RANK
12.18	FROM B-RANK TO RICHARDSBAY MEERENSEE FROM B-RANK TAXI RANK IN EMPANGENI TURN RIGHT TO JOIN TANNER ROAD AND TURN RIGHT TO R34 STRAIGHT TO RICHARDS BAY TAXI RANK AND RETURN ALONG R34, PASS ALKANSTRAND BEACH AND ALBORETUM AND PROCEED STRAIGHT TO BRANK AT EMPANGENI ALONG THE SAME ROUTE.



LGKZNG06-2017-MAY

REGION: ALL

1) Application Number: APP0088468

3) Applicant: LD NGWEZI ID NO. 8801155894085 Association: NOT AVAILABLE 2) Gazette Number: LGKZNG06-2017-MAY

4) Applicant Address: PO BOX 3147 ESIKHAWINI 3887

5) Existing Licence Holder: NOT APPLICABLE

ID NO. NOT APPLICABLE

6) Existing Licence Holder Address:

NOT APPLICABLE

7) Type of application: NEW OPERATING LICENCE

8) Operating Licence Number: NOTAVAILABLE

9) Vehicle Type: METERED TAXI

10) 1 X 0-8 (SEATED) + 0 (STANDING)

11) Region: UTHUNGULU

FROM REM 6 MATSHANA EMPANGENI PASS JOHN ROSS ROAD TO RICHARDS BAY PORT AND TO DIFFERENT POINTS WITHIN THE 50KM RADUIS AND RETURN THE SAME ROUTES.



LGKZNG06-2017-MAY

REGION: ALL

1) Application Number: APP0088471

3) Applicant: MP NDLOVU ID NO. 6906215659089

Association: HLUHLUWE L.AND L.DIST. TAXI OWNERS

ASS.

5) Existing Licence Holder: NOT APPLICABLE

ID NO. NOT APPLICABLE

2) Gazette Number: LGKZNG06-2017-MAY

4) Applicant Address: PO BOX 6431 HLUHLUWE 3960

6) Existing Licence Holder Address:

Operating Licence Number: NOTAVAILABLE

NOT APPLICABLE

7) Type of application: NEW OPERATING LICENCE

10) 1 X 13 (SEATED) + 0 (STANDING)

11) Region: UMKHANYAKUDE

9) Vehicle Type: MINIBUS

12.1 ROM HLUHLUWE TAXI RANK TO POINT WITHIN THE PROVINCE OF KZN ONLY. NO PICKING UP OR SETTING DOWN OF PASSENGERS EN ROUTE.

12.2 HLUHLUWE TO MTUBATUBA.

FROM HLUHLUWE TOWN, TURN RIGHT INTO R22 ROAD, PASS MKONGE FARM, TURN LEFT ONTO N2 ROAD, PASS BUSHLANDS AREA, MFEKAYI, CHARTERS CREEK, SHIKISHELA AREA, TURN LEFT ONTO R618 ROAD TO MTUBATUBA TOWN TAXI RANK AND RETURN USING THE SAME ROUTE.

8)

12.3 HLUHLUWE TO EMPANGEN.

I FROM HLUHLUWE TURN RIGHT ONTO R22 ROAD PASS MKONGE FARM, TURN LEFT ONTO N2 ROAD PROCEED TO MTUBA, KWAMSANE, MFOLOZI, MBONAMBI AREA, TURN RIGHT ONTO D249 NSELENI ROAD, PROCEED ONTO D342 ROAD, RICHARDSBAY, TURN RIGHT ONTO N2 ROAD, PASS NSEZI RIVER, TURN RIGHT ONTO R102 ROAD, PASS EMPANGENI RAIL AND BACK.

HLUHLUWE - DURBAN.

2207TM2206LS10146451,KZNBRCEMP000054632

FROM HLUHLUWE TOWN, USING THE SAME ROUTE AS ABOVE ON N2 ROAD, PASS EMPANGENI RAIL, DLANGEZWA, ON R102 ROAD PASS MTHUNZINI TURN LEFT ONTO R66 ROAD, GINGINDLOVU PROCEED TO DOKODWENI, TURN RIGHT ONTO N2 ROAD, TURN LEFT TO TUGELA PLAZA AND RIGHT ONTO 258 ROAD MADADENI, PROCEED TO N2 ROAD, TURN RIGHT ONTO R74 ROAD, TURN RIGHT ONTO D233 ROAD, PROCEED ONTO R102 ROAD, PASS ESHAKA VILLAGE, PROCEED ONTO M4 ROAD BALLITO, PROCEED ONTO N2 ROAD, PASS M43 ROAD TONGAAT, TURN LEFT ONTO M41 ROAD, UMHLANGA ROCKS, RIGHT TO M17 ROAD BEREA CENTRE AND BACK. 2207TM22077Z10146452,KZNBRCEMP000056433

HLUHLUWE TO MKUZE

FROM HLUHLUWE TOWN, TURN ONTO R22 ROAD, TURN LEFT ONTO N2 ROAD, PASS NGWENI, MHLOSINGA, BAYALA, TURN RIGHT TO MKHUZE TAXI RANK AND BACK.

HI UHI UWF - GAUTENG

2207TM1205GJ10146453,KZNBRCEMP0000056434

FROM HLUHLUWE TOWN, TURN RIGHT ONTO R22 ROAD, TURN RIGHT ONTO N2 ROAD, PASS MKUZE, PONGOLA, PIET RETIEF, PROCEED ONTO R29 ROAD, PASS EMELO, BETHAL, KINROSS, LEANDRA, TURN LEFT ONTO R29 ROAD, TURN RIGHT ONTO N17 ROAD, PASS SPRINGS, BRAKPAN TOLL PLAZA, PROCEED AND PASS GERMISTON, TURN LEFT ONTO N3 ROAD, TURN LEFT ONTO N17 ROAD PASS CLEVELAND, TURN LEFT ONTO RISSIK STREET, TURN RIGHT ONTO DEVILLIERS STREET, LEFT ONTO WANDERERS STREET, ENTERING PARK CITY RANK AND RETURN.

12.4 FROM HLUHLUWE TOWN, USING THE SAME ROUTE AS ABOVE ON N2 ROAD, PASS EMPANGENI RAIL, DLANGEZWA, ON R102 ROAD PASS MTHUNZINI TURN LEFT ONTO R66 ROAD, GINGINDLOVU PROCEED TO DOKODWENI, TURN RIGHT ONTO N2 ROAD, TURN LEFT TO TUGELA PLAZA AND RIGHT ONTO 258 ROAD MADADENI, PROCEED TO N2 ROAD, TURN RIGHT ONTO R74 ROAD, TURN RIGHT ONTO D233 ROAD, PROCEED ONTO R102 ROAD, PASS ESHAKA VILLAGE, PROCEED ONTO M4 ROAD BALLITO, PROCEED ONTO N2 ROAD, PASS M43 ROAD TONGAAT, TURN LEFT ONTO M41 ROAD, UMHLANGA ROCKS, RIGHT TO M17 ROAD BEREA CENTRE AND BACK



LGKZNG06-2017-MAY

REGION: ALL

	Trovinos or two Later Water	REGION: ALL
12.5	FROM HLUHLUWE TOWN, TURN ONTO R22 ROAD, TURN LEFT O MHLOSINGA, BAYALA, TURN RIGHT ONTO ROAD TO MKH	
12.6	FROM HLUHLUWE TOWN, TURN RIGHT ONTO R22 ROAD, TURN PONGOLA, PIET RETIEF, PROCEED ONTO R29 ROAD, PASS EME TURN LEFT ONTO R29 ROAD, TURN RIGHT ONTO N17 ROAD, PA PROCEED AND PASS GERMISTON, TURN LEFT ONTO N3 ROAD, CLEVELAND, TURN LEFT ONTO RISSIK STREET, TURN RIGHT ON WANDERERS STREET, ENTERING PARK CITY RANK AND RETURN	LO, BETHAL, KINROSS, LEANDRA, SS SPRINGS, BRAKPAN TOLL PLAZA, TURN LEFT ONTO N17 ROAD PASS NTO DEVILLIERS STREET, LEFT ONTO
12.7	NHLWATHI TO HLUHLUWE TAXI RANK.	
	FROM NHLWATHI CLINIC P451 ROAD PASS TEBHA, MATSHAMHL P475 PASS ZIBAYENI TRIBAL, NGODINI AREA AND PASS ZIFUND NGANWINI ONTO R22 ROAD PASS SIMOLO AREA TREE LODGE U PROCEED AND PASS MKONGE FARM TO HLUHLUWE TAXI RANI	ENI MACABUZELA AND TURN LEFT AT JMZINENE RIVER AND CROSS N2 ROAD
12.8	HLUHLUWE TAXI RANK TO HLABISA.	
	FROM HLUHLUWE TAXI RANK TURN RIGHT TO PROCEED TO R2. CROSS N2 ROAD PASS TREE LODGE KWASIMOLO AND TURN RI ZIEUNDENI SCHOOL NGOODINI AREA, EZIBAYENI TRIBAL, PASS TURN LEFT ONTO P475 PASS NHLWATHI CLINIC, PROCEED AND WELA RIVER AND INZIMANENI RIVER PROCEED PASS HLABISA RETURN THE SAME ROUTE.	GHT ONTO P475 ROAD PASS KWESAMATHONGA, KWATEBA AND PASS SOKESIMBONE STORE CROSS
12.9	HLUHLUWE TAXI RANK TO NONGOMA TAXI RANK.	
	FROM HLUHLUWE TURN RIGHT TO R22 ROAD PASS MKONGE FALODGE TURN RIGHT ONTO P475 ROAD PASS ZIFUNDENI NGODI MTHWADLANA STORE, EVUKANE AREA CROSS IWELA RIVER AN ROAD PASS MVULAZI AREA, BHEKUMTHETHWA, IMONA RIVER TO THE SAME ROUTE.	NI AREA ZIBAYENI TRIBAL, ND PROCEED TURN RIGHT ONTO R618
12.10	HLUHLUWE TO MBAZWANE TAXI RANK.	
	FROM HLUHLUWE TAXI RANK TURN LEFT ONTO R22 ROAD PAS: PROCEED ONTO R22 ROAD. PASS FALSE BAY, KWAKAAS, MDU MKUZE RIVER PROCEED ONTO R22 ROAD TO MBAZWANE TAXI ROUTE.	KU, AND MNQOBOKAZI PASS LOWER
12.11	.MNQOBOKAZI TO HLUHLUWE TAXI RANK	
	FROM MNQOBOKAZI INTO R22 ROAD PASS KWAGIBA SCHOOL, I MAKHASA TRIBAL, PROCEED AND PASS ISIBHIAYI RIVER, KWAK TOWN AND RETURN TO THE SAME ROUTE.	
12.12	NOMPONDO TO HLUHLUWE TAXI RANK.	
	FROM NOMPONDO STORE ONTO D856 PASS NCEMANE TURN O MAZINYWENI, KWABHEJANE, MGANWINI, KWASIMOLO AND CRC LODGE AND CROSS N2 ROAD MKONGE FARM TO HLUHLUWE A	SS UM ZINENE RIVER PASS TREE



LGKZNG06-2017-MAY

REGION: ALL

Gazette Number: LGKZNG06-2017-MAY

1) Application Number: APP0088503

3) Applicant: TD MBELE ID NO. 3008020272084

Association: MTWALUME TAXI ASSOCIATION

4) Applicant Address:

PO BOX 35495 HIBBERDENE KWAZULU-NATAL

4220

2)

ID NO. 2912255316089

6) Existing Licence Holder Address:

PO BOX35495 HIBBERDENE KWAZULU-NTAL 4220

7) Type of application: DECEASED TRANSFER

Existing Licence Holder: MBELE DL

8) Operating Licence Number:

LGKZN1003000439

9) Vehicle Type: MINIBUS

10) 1 X 15 (SEATED) + 0 (STANDING)

11) Region: UGU-OGWINI

10) 1 X 13 (SEATED) + 0 (STANDING)

12.1 FROM MTWALUME ALONG OLD MAIN ROAD UMZINTO RIGHT TURN INTO MTWALUME STATION NO.79,LEFT TURN INTO N2 FREEWAY LEFT TURN INTO IFAFA BEACH NO.84 DROP AND PICK UP BACK TO N2 FREEWAY ALONG LEFT TURN INTO PARK RYNIE UMZINTO 104 ALONG WEST OF PARK RYNIE TO UMZINTO, RIGHT TURN INTO UMZINTO ALONG LEFT TURN INTO UMZINTO TAXI RANK.

-OR-

FROM MTWALUME TAXI RANK LEFT TURN INTO UMZINTO OLD MAIN ROAD ALONG LEFT TURN INTO ESPERANZA MAIN ROAD TO UMZINTO ALONG RIGHT INTO UMZINTO MAIN ROAD ALONG RIGHT TURN INTO UMZINTO TAXI RANK OR RIGHT TURN INTO PARK RYNIE OLD MAIN ROAD ALONG SCOTTBURGH HOSPITAL RIGHT TURN INTO SCOTTBURGH HOSPITAL RIGHT TURN INTO SCOTTBURGH TAXI RANK DROP OFF OR ALONG PENNINGTON DROP OFF RENISHAW STATION BACK TO UMZINTO TAXI RANK.

RETURN JOURNEY

ALONG MAIN ROAD UMZINTO LEFT TURN INTO PARK RYNIE ROAD RIGHT TURN INTO N2 FREEWAY ALONG LEFT TURN INTO IFAFA BEACH 84 DROP BACK INTO N2 FREEWAY LEFT TURN INTO UMZUMBE RIGHT TURN ALONG MTWALUME 79 LEFT TURN INTO PORT SHEPSTONE OLD MAIN ROAD ALONG RIGHT TURN INTO MTWALUME TAXI RANK.

-OR

RETURN FROM UMZINTO TAXI RANK ALONG MAIN ROAD RIGHT TURN INTO HIBBERDENE OLD MAIN ROAD ALONG RIGHT TURNS MTWALUME TAXI RANK.



LGKZNG06-2017-MAY

REGION: ALL

1) Application Number: APP0088517

3) Applicant: SANELE RICHMAN NGCONGO ID NO. 8209245657084 Association: NOT AVAILABLE

Existing Licence Holder: NOT APPLICABLE

ID NO. NOT APPLICABLE

2) Gazette Number: LGKZNG06-2017-MAY

4) **Applicant Address:** P.O BOX 46413 HIBBERDENE 4220

Existing Licence Holder Address:

Operating Licence Number: NOTAVAILABLE

NOT APPLICABLE

7) Type of application: NEW OPERATING LICENCE

9) Vehicle Type: MINIBUS

1 X 15 (SEATED) + 0 (STANDING)

11) Region: UGU-OGWINI

FROM MTWALUME R102, MARKET BUS-STOP AND STRAIGHT TO N2 HARDING MAIN ROAD, 12.1 MERLEWOOD PRIMARY AND SECONDAY SCHOOL, ALBERSVILLE JAY HINDU PRIMARY SCHOOL AND

8)

RETURN.



LGKZNG06-2017-MAY

REGION: ALL

Application Number: APP0088518

Applicant: □ AMPHITHEATRE BACKPACKERS ID NO. 2000/007574/23

Association: NOT AVAILABLE

Existing Licence Holder: NOT APPLICABLE

ID NO. NOT APPLICABLE

Type of application: NEW OPERATING LICENCE

9) Vehicle Type: MINIBUS

11) Region: UTHUKELA

Gazette Number: LGKZNG06-2017-MAY 2)

4) **Applicant Address:** P O BOX 30 **JAGERSRUST** KWAZULU NATAL 3354

Existing Licence Holder Address: 6)

NOT APPLICABLE

Operating Licence Number: NOTAVAILABLE 8)

10) 1 X 15 (SEATED) + 0 (STANDING)

12.1 CHARTER SERVICE AND THEIR PERSONAL EFFECTS:

> FROM OLIVIERSHOEK PASS R17 TO PRE-ARRANGED PICK UP POINTS WITHIN THE PROVINCE OF KWAZULU NATAL AND RETURN OR WITHIN REPUBLIC OF SOUTH AFRICA.



LGKZNG06-2017-MAY

REGION: ALL

1) Application Number: APP0088519

3) Applicant:

GASTA TRANSPORT AND TRADING

ID NO. 201534102007

Association: NOT AVAILABLE

5) Existing Licence Holder: NOT APPLICABLE

ID NO. NOT APPLICABLE

7) Type of application: NEW OPERATING LICENCE

9) Vehicle Type: METERED TAXI

11) Region: UTHUNGULU

2) Gazette Number: LGKZNG06-2017-MAY

4) Applicant Address: PO BOX 60135 RICHARDS BAY 3900

Existing Licence Holder Address:

NOT APPLICABLE

8) Operating Licence Number: NOTAVAILABLE

10) 1 X 0-8 (SEATED) + 0 (STANDING)

from 23 cyperus walk, aquadene to various points within 50km radius. reach destination and return the same route



LGKZNG06-2017-MAY

REGION: ALL

Application Number: APP0088525

Applicant: AMPHITHEATRE BACKPACKERS CC ID NO. 2000/007574/23

Association: NOT AVAILABLE

Existing Licence Holder: NOT APPLICABLE

9) Vehicle Type: MINIBUS

ID NO. NOT APPLICABLE

Type of application: NEW OPERATING LICENCE

11) Region: UTHUKELA

2) Gazette Number: LGKZNG06-2017-MAY

4) **Applicant Address:** P O BOX 30 **JAGERSRUST** KWAZULU NATAL 3354

Existing Licence Holder Address: 6) NOT APPLICABLE

Operating Licence Number: NOTAVAILABLE 8)

10) 1 X 15 (SEATED) + 0 (STANDING)

12.1 CHARTER SERVICE AND THEIR PERSONAL EFFECTS:

> FROM OLIVIERSHOEK PASS R17 TO PRE-ARRNGED PICK UP POINTS WITHIN THE PROVINCE OF KWAZULU NATAL AND RETURN OR WITHIN THE REPUBLIC OF SOUTH AFRICA.



LGKZNG06-2017-MAY

REGION: ALL

1) Application Number: APP0088526

Applicant: AMPHITHEATRE BACKPACKERS CC ID NO. 2000/007574/23

Association: NOT AVAILABLE

2) Gazette Number: LGKZNG06-2017-MAY

4) **Applicant Address:** P O BOX 30 **JAGERSRUST** KWAZULU NATAL 3354

6)

5) Existing Licence Holder: NOT APPLICABLE

ID NO. NOT APPLICABLE

Existing Licence Holder Address:

NOT APPLICABLE

Type of application: NEW OPERATING LICENCE

Operating Licence Number: NOTAVAILABLE

9) Vehicle Type: MINIBUS

1 X 15 (SEATED) + 0 (STANDING) 10)

11) Region: UTHUKELA

12.1 CHARTER SERVICE AND THEIR PERSONAL EFFECTS:

FROM OLIVIERSHOEKPASS R74 TO PER-ARRANGED PICK UP POINTS WITHIN THE PROVINCE OF

KWAZULU NATAL AND RETURN OR WITHIN REPUBLIC OF SOUTH AFRICA.



LGKZNG06-2017-MAY

REGION: ALL

1) Application Number: APP0088546

3) Applicant: ES MNGADI ID NO. 7003215553089

Association: VULAMEHLO TAXI OWNERS

ASSOCIATION

5) Existing Licence Holder: NOT APPLICABLE

ID NO. NOT APPLICABLE

7) Type of application: NEW OPERATING LICENCE

9) Vehicle Type: MINIBUS

11) Region: UGU-OGWINI

2) Gazette Number: LGKZNG06-2017-MAY

4) Applicant Address: PO BOX 11286 UMZINTO KWAZULU-NATAL 4200

6) Existing Licence Holder Address:

NOT APPLICABLE

8) Operating Licence Number: NOTAVAILABLE

10) 1 X 15 (SEATED) + 0 (STANDING)



LGKZNG06-2017-MAY

REGION: ALL

12.1 UMKOMAAS TO DURBAN

FROM THE TAXI RANK IN UMKOMAAS DRIVE ALONG PATTERSON STREET BECOMING HARVEY ROAD TURN LEFT INTO MOODIE STREET THEN CONTINUE AND TURN RIGHT INTO R102 FROM SCOTTBURGH, AND PROCEED STRAIGHT ALONG R102 NORTH PASSING IIFRACOMBE, AND EITHER TURN LEFT INTO P491 WHICH LEADS TO N2 FREEWAY TOWARDS NORTH.

ALTERNATIVELY.

FOR THE PURPOSES OF SETTING DOWN PASSENGERS EN ROUTE CONTINUE ALONG R102. TURN LEFT INTO R603 (KINGSWAY/WINKLESPRUIT) AND RIGHT INTO N2 ON RAMP PROCEED ALONG N2 FREEWAY THEN LEFT INTO SEADOONE ROAD DOONSIDE OFF RAMP AFTER SETTING DOWN PASSENGERS AT A DESIGNATED AREA DRIVE BACK TO N2 FREEWAY NORTHWADS. TURN LEFT INTO ADAMS ROAD OFF RAMP AND LEFT INTO LEWIS DRIVE THEN LEFT AGAIN INTO ADAMS ROAD IN AMANZIMTOTI. TURN RIGHT INTO KINGSWAY R102 AND LEFT INTO ADAMS ROAD AND THEN DRIVE BACK INTO N2 FREEWAY.

ALTERNATIVELY,

TURN LEFT INTO MOSS KOLNIC DRIVE, RIGHT INTO R102 KINGSWAY AND THEN PROCEED ALONG R102 PASSING KINGSWAY HISPITAL. LEFT INTO HEATHER ROAD AND LEFT AGAIN INTO DICKENS ROAD THEN RIGHT INTO N2 FREEWAY NORTHWARDS AND CONTINUED DRIVING ALONG THE FREEWAY. ON ARRIVAL AT PROSPECTON TURN LEFT INTO JOYNER ROAD BECOMING JEFFELS ROAD AND PROCEED ALONG THEN TURN RIGHT INTO WILCOX ROAD M35 AND THEN TURN RIGHT INTO PROSPECTON ROAD THEN LEFT INTO N2 FREEWAY NORTHWARDS AND PROCEED ALONG TOWARDS DURBAN.

ALTERNATIVELY.

TURN LEFT INTO PROSPECTON ROAD AND RIGHT INTO OLD MAIN ROAD AND RIGHT INTO PRINCE MCWAYIZENI DRIVE. TURN RIGHT INTO M30 THEN JOIN R102 SOUTH COAST ROAD TOWARDS MEREBANK THEN DURBAN.

ALTERNATEVELY,

FROM OLD MAIN ROAD IN ISIPINGO AREA TURN RIGHT INTO RANA ROAD THEN THEN LEFT INTO R102 TOWARDS DURBAN. PROCEED ALONG AND JOIN M4 INKOSI ALBERT LUTHULI AND CONTINUE DRIVING ALONG M4, OR TURN LEFT INTO AN OFF RAMP NEAR CLAIRWOOD HORSE RACE COURSE AND PROCEED ALONG HIMALAYAS ROAD THEN TURN RIGHT INTO R102 SOUTH COAST ROAD THEN CARRY ON ALONG R102 SOUTH COAST ROAD.

ALTERNATIVELY,

TURN RIGHT INTO QUALITY STREET IN JACOBS EITHER TURN LEFT INTO M4 INKOSI ALBERT OR PRECEED ALONG QUALITY STREET THEN TURN LEFT INTO BALFOR ROAD BECOMING JACOBS ROAD THEN RIGHT INTO M4 ON RAMP AND DRIVE ALONG TOWARDS DURBAN. ALONG SOUTH COAST ROAD R102 FITHER

- (A) TURN LEFT INTO M7 / EDWIN SWALES DRIVE THEN RIGHT INTO R102 UMBILO DIRECTION AND PROCEED ALONG R102N BECOMING UMBILO ROAD AND FINALLY TURN RIGHT INTO BEREA AND JOIN WEST STREET..
- (B) PROCEED AND JOIN WISLEY ROAD TOWARDS MAYDON WARF THEN JOIN MYDON ROAD AND TURN LEFT INTO M11 / MOORE ROAD.
- (C)LEFT INTO M7 RIGHT ON M5 TOWARDS UMBILO DIRECTION AGAIN INTO UMBILO ROAD BECOMING THEN DRIVE FORWARD AS STATED IN PARAGRAPH 9A0 ABOVE.



LGKZNG06-2017-MAY

REGION: ALL

12.2 DUDUDU TO DURBAN

FROM DUDUDU TAXI RANK PICK-UP PASSENGERS FROM ALL MAIN SUCH AS D1112 AND OTHER UNMARKED ROADS, THEN DRIVE ALONG ROAD NUMBER P77 BECOMING P77/0 WHICH BECOMES P197/3 TURN RIGHT INTO ROAD NUMBER P78 THEN LEFT INTO N2 FREEWAY TOWARDS NORTH AND DRIVE ALONG AS STATED IN ROUTE1 ABOVE.

ALTERNATIVELY:

ALONG P197/3 TURN RIGHT INTO P188 THEN LEFT INTO N2 FREEWAY NORTH AND PROCEED AS STATED IN ROUTE 1 ABOUVE.

REVERSE ROUTE:

FROM NUMBER 68A IN DURBAN DRIVE BACKWARDS AS STATED ABOVE ROUTE 1 THEN ALONG N2 FREEWAY EITHER TURN RIGHT INTO ROAD NUMBER P188 OR TAKE AN OFF RAMP AT UMKOMAAS AND JOIN ROAD NUMBER P78 TOWARDS THE LEFT THEN DRIVE BACK TO THE STARTING POINT USING THE SAME FORWARD ROUTE.

12.3 FROM PICK-UP POINTS IN SETTLEMENTS SUCH AS VISHAVISHA, MOSHANA, CHIBINI TAXI RANK ETC., DRIVE ALONG MARKED AND UNMARKED ROADS SUCH AS D965, D970, D1101, ETC PROCEED ALONG INTO RAD NUMBER P77 THEN DRIVE ALONG AS STATED IN ROUTE 2 ABOVE TO THE DESTINATION POINT

REVERSE ROUTE:

FROM RANK NUMBER 68A IN DURBAN DRIVE BACKWARDS AS STATED IN THE REVERSE ROUTE2 ABOVE THEN PROCEED BACK TO THE DIFFERENT PICK-UP POINTS MENTIONED TO THE DESTINATION POINTS.

12.4 FROM PICK-UP POINTS IN MARKED AND UNMARKED ROADS SUCH AS D971, D972, TWO STICKS ROAD, ETC. AND PROCEED ALONG ROAD NUMBER P77 AND DRIVE ALONG AS STATED IN ROUTE 2 ABOVE TO THE DESTINATION POINTS.

REVERSE ROUTE:

FROM PICK-UP NUMBER 68A IN DURBAN DRIVE BACKWARDS AS STATED IN THE REVERSE ROUTE 2 ABOVE THEN FOLLOW THE DIRECTION AS GIVEN IN ROUTE 4 BACK TO ALL THE PICK-UP POINTS.

12.5 TSHEKOMBE DUDUDU TO UMZINTO

FROM PICK-UP POINTS IN SETTLEMENTS SUCH AS ESIKEBHENI, QIKO, LEMBE, MANDLAKAPHELI, ETC, THEN TRAVEL ALONG MARKED AND UNMARKED ROADS SUCH AS D1109, D1068, D1069, ETC, PROCEED ALONG ROAD NUMBER P77 AND PICK-UP PASSENGERS AT EMSAHWENI TAXI RANK THEN DRIVE ALONG ROAD NUMBER P77/0 AND JOIN ROAD NUMBER P197/3 WHICH LEADS TO AMANDAWE JUCTION TAXI RANK AT THE CORNER PF P197/3 AND P188 THEN SET DOWN PASSENGERS OF DERPARTING TO UMZINTO. DRIVE ALONG P197 /3 BECOMING MAIN ROAD IN UMZINTO AND TURN RIGHT INTO ROAD NUMBER R16 AND DRIVE BACK USING MAIN ROAD AND THEN RIGHT INTO THE TAXI RANK IN UMZINTO.

REVERSE ROUTE.

FROM UMZINTO TAXI RANK TURN RIGHT INTO MAIN ROAD BECOMING ROAD NUMBER P197 /3 THEN DRIVE BACKWARDS USING THE SAME FORWARD ROUTE.

12.6 VULINDLELA RURAL AREA TO UMKOMAAS

FROM PICK-UP POINTS IN ALL SETTLEMENTS IN VULINDLELA AREA AND TRAVEL ALONG MARKED AND UNMARKED ROADS SUCH AS D963, D152, D736, ETC THEN PROCEED ALONG CROWDER MAIN ROAD AND / OR D1112 TOWARDS DUDUDU PICK-UP PASSENGERS AT TSHENKOMBE AREA AND EMSAHWENI TAXI RANK THEN DRIVE BACKWARDS ALONG THE SAME ROADS. FROM CROWDER MAIN ROAD TURN RIGHT INTO ROAD NUMBER P197 /3 THEN LEFT INTO ROAD NUMBERP78 AND PROCEED STRAIGHT THEN RIGHT INTO ROBINSON STREET AND LEFT INTO BISSET STREET THEN PARK AT A CORNER OF PATTERSON STREET AND BISSET STREEET IN UMKOAAS TAXI RANK.

REVERSE ROUTE.

FROM UMKOMAAS TAXI RANK JOIN PATTERSON STREET BECOMING MACLEAN STREET AND THEN PROCEED ALONG JOINING ROAD NUMBER P78 EITHER TURN RIGHT INTO CALENDULA AVENUE THEN PROCEED ALONG ROAD NUMBER P78 AND TURN RIGHT INTO P197/3 THEN JOIN CROWDER MAIN ROAD USING THE SAME FORWARD ROUTE IN REVERSE.



LGKZNG06-2017-MAY

REGION: ALL

12.7 AMANDAWE TO DURBAN

FROM AMANDAWE JUCTION TAXI RANK PROCEED ALONG R102 / P188 TURN LEFT INTO N2 FREEWAY TOWARDS NORTH AND DRIVE ALONG AS STATED ABOVE IN ROUTE 1.

ALTERNATIVELY:

FROM AMANDAWE JUNCTION TAXI RANK PROCEED ALONG ROAD NUMBER P197 / 3 TURN RIGHT INTO ROAD NUMBER P78 THEN LEFT INTO N2 FREEWAY NORTH AND THEN PROCEED AS STATED IN ROUTE

AI TERNATIVEI Y

DROM AMANDAWE JUNCTION TAXI RANK PROCEED ALONG ROAD NUMBER P197/ 3 DRIVE STRAIGHT AND AFTER PASSING SAPPI THEN MAGABHENI AND TURN RIGHT AND JOIN N2 FREEWAY NORTH.

12.8 AMANDAWE TO SCOTTBURGH FROM AMANDAWE JUCTION TAXI RANK PROCEED ALONG R102/ P188 TURN RIGHT INTO R102 SCOTTBURGH DIRECTION THEN LEFT AIRTH STREET THEN PARK IN THE TAXI RANK IN SCOTTBURGH.

REVERSE ROUTE:

FOR PURPOSE OF SETTING DOWN PASSENGERS WHOSE DESTINATION POINTS IS PARK RYNE, PROCEED ALONG AIRTH STREET TOWARDS SCOTT STREET TRAFFIC CIRCLE THEN DRIVE BACK INTO AIRTH STREET AND DRIVE STRAIGHT THEN TURN LEFT INTO R102 AND FOLLOW THE SAME FORWARS ROUTE IN REVERSE, AS STATED ABOVE IN 12. THE DIRECTION WILL LEAD BACK TO THE STARTING POINT IN AMANDAWE JUNCTION. TO PARK RYNE, PROCEED LEFT ALONG R102 AND DRIVE STRAIGHT INTO PARK RYNE TAXI RANK ON THE LEFT HAND SIDE. AFTER SETTING DOWN PASSENGERS USING THE ROAD R102 TO THE STARTING POINT.

12.9 AMAHLONGWA TO SCOTTBURGH

FORM PICK-UP POINTS IN AMAHLONGWA RURAL AREA ALONG ALL UNMARKED ROADS WHICH LEAD TO THE MAIN ROAD NUMBER P197/3, TURN LEFT INTO ROAD NUMBER P188 BECOMING R102 SCOTTBURGH DIRECTION THEN FOLLOW THR ROUTE AS STATED IN ROUTE 12 ABOVE TO BOTH DESTINATION POINTS

REVERSE ROUTE:

SAME AS THE REVERSE ROUTE IN 12 ABOVE, THEN ALONG ROAD NUMBER P197/ 3 DRIVE BACK TO ALL PICK-UP POINTS USING THE SAME FORWARD ROUTES WHICJ WERE USE IN 12 ABOVE.

12.10 AMANDAWE TO DURBAN

FROM AMANDAWE JUCTION TAXI RANK PROCEED ALONG P188 BECOMING R102 SCOTTSBURGH DIRECTION TURN LEFT INTO R102 UMKOMAAS PROCEED ALONG R102 PASSING IIFRACOMBE THEN DRIVE TO THE DESTINATION POINTS USING THE SAME FORWARD ROUTE IN 1 ABOVE.

ALTERNATIVELY.

FROM AMANDAWE JUCTION TAXI RANK PROCEED ALONG P197/ 3 TURN RIGHT INTO P78 THEN LEFT INTO N2 FREEWAY NORTH AND DRIVE ALONG AS STATED ABOVE IN ROUTE 1 CARRY ON WITH P78 BECOMING MACLEAN STREET THEN TURN RIGHT INTO PATTERSON STREET BECOMING HARVEY STREET, TURN LEFT INTO MOODIE STREET THE RIGHT INTO R102 FROM SCOTTBURGH. AFTER PASSING IIFRACOMBE THEN UMGABABA CONTINUED ALONG AND FOLLOW THE SAME FORWARD ROUTE IN 1 ABOVE

REVERSE ROUTE FROM RANK NUMBER 68A IN DURBAN FOLLOW THE REVERSE ROUTE AS STATED IN 1 ABOVE THEN ALONG N2 FREEWAY EITHER TAKE AN OFF RAMP AT UMKOMAAS AND JOIN P78 THEN DRIVE BACKWARDS USING THE SAME FORWARD ROUTE IN REVERSE TO THE STARTING POINT OR TURN LEFT INTO R102 SCOTTBURGH THEN RIGHT INTO P188 AND DRIVE BACK TO THE STARTING POINT.

12.11 UMKOMAAS TO UMGABABA.

FROM THE TAXI RANK IN UMKOMAAS DRIVE ALONG PATTERSON STREET BECOMING HARVEY STREET THEN TURN LEFT INTO MOODIE STREET AND RIGHT INTO R102 FROM SCOTTBURGH, CONTINUED ALONG PASSING IIFRACOMBE THEN ARRIVE AT UMGABABA.

REVERSE ROUTE.

FROM A TAXI RANK IN UMGABABA JOIN R102 THEN DRIVE ALONG BACK TO THE STARTING POINT.



LGKZNG06-2017-MAY

REGION: ALL

12.12 FROM ALL PICK-UP POINTS ALONG ALL MARKED AND UNMARKED ROARDS PROCEED ALONG P197/ 3 TURN BACK AT AMANDAWE JUCTION CORNER OF P197/ 3 AND P188 THEN PROCEED ALONG P197/ 3 UNTIL ARRIVING AT A DESTINATION POINT.

REVERSE ROUTE:

FROM THE TAXI RANK IN UMZINTO DRIVE BACKWARDS THEN PROCEED ALONG TO ALL THE PICK-UP POINTS.

12.13 FROM ALL PICK-UP POINTS ALONG ALL MARKED AND UNMARKED ROADS PROCEED ALONG P197/ 3 THEN FOLLOW THE ROUTE TO THE DESTINATION POINTS.

REVERSE ROUTE

USE THE SAME REVERSE ROUTE THEN PROCEED ALONG TO ALL THE PICK-UP POINTS.

12.14 FROM UMZINTO TAXI RANK TURN RIGHT INTO ROAD NUMBER P197/ 3 PASS AMANDAWE JUNCTION AND PROCEED ONTO AMAHLONGWA AREA STILL TRAVELLING ALONG THE SAME ROAD, TURN RIGHT INTO ROAD NUMBER P78. CONTINUE ALONG AND PASS CRAIGIEBURN AND ON ARRIVAL AT UMKOMAAS P78 BECOMES MACLEAN STREET THEN TURN RIGHT INTO ROBINSON STREET AND THEN LEFT INTO BISSET STREET AND PARK IN THE TAXI RANK AT THE CORNER OF PATTERSON STREET AND BISSET STREET.

REVERSE ROUTE:

FROM THE RANK IN UMKOMAAS PROCEED ALONG PATTERSON STREET BECOMING MACLEAN STREET THEN JOIN ROAD NUMBER P78 AND DRIVE BACKWARDS TO THE STARTING POINT USING THE SAME FORWARD ROUTE.

12.15 SCOTTBURGH TO ISIPINGO.

FROM SCOTTBURGH TAXI RANK PROCEED ALONG AIRTH STREET THEN TURN RIGHT INTO R102 FROM PARK RYNE CONTINUE ALONG PASSING UMKOMAAS THEN IIFRACOMBE AND CONTINUED ALONG R102 USING THE SAME FORWARD ROUTE IN 1 OR ALTERNATIVELY, ALONG ON R102 PARK RYNE TURN LEFT INTO R102 SCOTTBURGH BECOMING P188 DRIVE STRAIGHT AND TURN RIGHT INTO ROAD NUMBER P197/3 PASSING AMAHLONGWA AREA THEN TURN RIGHT INTO P78 AND LEFT INTO N2 FREEWAY NORTH TOWARDS AMANZIMTOTI THEN FOLLOW THE SAME DIRECTION AS IN ROUTE 1 ABOVE. ALONG N2 FREEWAY TURN LEFT INTO JOYNER ROAD (PROSPECTON WEST) RIGHT INTO WILCOX ROAD M35 LEFT INTO PROSPECTON ROAD AND LEFT AGAIN INTO OLD MAIN ROAD THEN RIGHT INTO ALEXANDER ROAD THEN PROCEED STRAIGHT TO THE TAXI RANK ON THE LEFT HAND SIDE

REVERSE ROUTE.

FROM ISIPINGO TAXI RANK PROCEED ONTO ALEXANDER AVENUE AND LEFT INTO THOMAS AVENUE THEN RIGHT INTO INWABI ROAD AND TURN LEFT INTO OLD MAIN ROAD AND THEN RIGHT INTO PROCPECTON ROAD AND DRIVE BACK TO THE STARTING POINT USING THE SAME FORWARD ROUTE IN REVERSE.

12.16 FROM VULAMEHLO TAXI RANK TO POINT WITHIN THE KZN ONLY. NO PICKING UP OR SETTING DOWN OF PASSENGERS EN ROUTE.



Retief Street,

LGKZNG06-2017-MAY

REGION: ALL

1) Application Number: APP0088561

3) Applicant: KM DLAMINI ID NO. 6003215355080

Association: BULWER & DONNYBROOK TAXI

ASSOCIATION

2) Gazette Number: LGKZNG06-2017-MAY

4) Applicant Address: P O BOX 22148 MAYORS WALK PMBURG KWAZULU-NATAL

3201

5) Existing Licence Holder: NOT APPLICABLE

ID NO. NOT APPLICABLE

6) Existing Licence Holder Address:

NOT APPLICABLE

7) Type of application: NEW OPERATING LICENCE

8) Operating Licence Number: LKNKZN0146201

9) Vehicle Type: MINIBUS

10) 1 X 13 (SEATED) + 0 (STANDING)

11) Region: SISONKE

12.1 Route 1

Bulwer to Pietrmaritzburg

INBOUND - FORWARD

From (Origin): Bulwer

ROUTE: MR7, Moses Mabhida (Edendale) Road, Langalibalele (Longmarket) Street,

Pietermaritz Street, Havelock Street

To (Destination): Baverstock Taxi Terminal-off Pine/Havelock (KPC0037)

OUTBOUND - RETURN

From (Origin): Baverstock Taxi Terminal-off Pine/Havelock (KPC0037)

Route -Passig: Havelock Street, Pine Street, Moses Mabhida (Edendale) Road, MR7

To (Destination): Bulwer

12.2 Route 3

Centecow Mission to Pietemaritzburg

INBOUND - FORWARD

From (Origin): Centecow Mission

Route - Passing: (D1349, D1345, P427, P422), MR7 Moses Mabhida (Edendale)Road,Langalibalele (Longmarket)

Street, Retief Street, Pietermaritz Street, Havelock Street

To (Destination): Baverstock Taxi Terminal- off Pine/Havelock (KPC0037)

OUTBOUND - RETURN

From (Origin): Baverstock Taxi Terminal-off Pine/Havelock (KPC0037)

Route - Passing: Havelock Street, Pine Street, Moses Mabhida (Edendale) Road, MR7, (P422, P427, D1345,

D1349)

To (Destination): Centecow Mission



LGKZNG06-2017-MAY

REGION: ALL

12.3 Route 4

Bulwer to Durban

INBOUND:

From (Origin): Bulwer

Route - Passing: D782,MR23, MR7, Moses Mabhida (Edendale) Road, Archie Gumede (Newport) Road, Gladys Manzi (Murray) Road, CB Downes, Market, N3, M13, Old Main Road, Crompton Road, M13, N3 To (Destination): Durban

OUTBOUND:

From (Origin): Durban

Route - Passing: N3, Market Road, CB Downes, Gladys Manzi (Murray)Road, aRCHIE gUMEDE (Newprt),

Moses Mabhida (Edendale) Road, MR7, MR23,D782

To (Destination): Bulwer

Restrictions:

In Pinetown, only off-loading of passengers is permitted. The loading of passengers in Pinetown is not permitted.

12.4 Route 5

Bulwer to Hlanganani

INBOUND -FORWARD

From (Origin): Bulwer

ROUTE: MR23, MR7, D1220, MR7, P419, D1208, return P419, D1208,

To (Destination): Hlanganani

OUTBOUND - RETURN

From (Origin): Hlanganani

Route - Passing: P419, MR7 D1220, return D1220, MR7, MR23

To (Destination) Bulwer



LGKZNG06-2017-MAY

REGION: ALL

12.5 Route 6

Bulwer to Ixopo

INBOUND:

From (Origin): Bulwer Route - Passing: MR7, MR23 To (Destination): Ixopo

OUTBOUND; - RETURN

From (Origin): Ixopo Route - Passing: MR23,MR7 To (Destination): Bulwer

12.6 Route 7

Bulwer to Underberg

INBOUND - FORWARD

From (Origin): Bulwer Route - Passing: MR7.P126 To (Destination): Underberg

OUTBOUND - RETURN

Underberg From (Origin): Route - Passing: P126,MR7 To (Destination): Bulwer

12.7 Route 8

Donnybrook to Creighton

INBOUND - FORWARD

From (Origin): Donnybrook Route - Passing: MR23,MR8,P246 To (Destination): Creighton

OUTBOUND - RETURN

From (Origin): Underberg Route - Passing: P246, MR8,P89,MR23 To (Destination): Bulwer



LGKZNG06-2017-MAY

REGION: ALL

12.8 Route 9

Centecow Mission to Ixopo

INBOUND - FORWARD

From (Origin): Centecow Mission Route - Passing: D1349, D1345, P427,MR8, MR23 To (Destination): Ixopo

OUTBOUND:

From (Origin): Ixopo Route - Passing: MR23, MR8,P427,D1345,D1349 To (Destination): Centowow Mission



LGKZNG06-2017-MAY

REGION: ALL

1) Application Number: APP0088562

Applicant: BR ISMAIL ID NO. 6008075149051

Association: CHATSWORTH MINIBUS ASSOCIATION

5) Existing Licence Holder: NOT APPLICABLE ID NO. NOT APPLICABLE

7) Type of application: NEW OPERATING LICENCE

11) Region: NINGIZMU 2

2) Gazette Number: LGKZNG06-2017-MAY

4) Applicant Address: 130 MOORTON DRIVE MOORTON CHATSWORTH 4092

6) Existing Licence Holder Address: NOT APPLICABLE

Operating Licence Number: LKNKZN0131072

10) 1 X 13 (SEATED) + 0 (STANDING)

12.1 APPROVED ROUTES

Vehicle Type: MINIBUS

CHATSWORTH MINIBUS ASSOCIATION

1. FROM PRIVATE RANKING FACILITIES: CHECKERS CENTRE IN JOYHURST STREET TO SHALLCROSS RIDGE CENTRE in Link Road, turn right into Joyhurst Street, turn right into Chatsworth Circle, left into Croftdene Drive, right into Montdene Drive, left into Road 702, left into Road 701, right into Road 751, right into Moorton Drive, left into Arena Park Drive, direct to Moorcross Drive, right into Crossmoor Drive, left into Moorcross Drive, right into Klaarwater Road, right into Link Road, up until Shallcross Ridge Centre and return along the same route to Checkers Centre in Joyhurst Street.

- 2. FROM PRIVATE RANKING FACILITIES: CHECKERS CENTRE IN JOYHURST STREET TO LOTUS GARAGE IN CHATSWORTH MAIN ROAD, right Bhaktivedanta Swami Circle, right into Main Street, direct into Florence Nightingale Drive, left into Sunset Avenue, left into Erica Avenue, right into Syringa Avenue, left into Woohurst Drive, right into Collier Avenue, left into Chatsworth Main Road, and proceed to Lotus Garage and return along the forward route in reverse to Checkers Centre in Joyhurst Street.
- 12.3 3. FROM PRIVATE RANKING FACILITIES: CHECKERS CENTRE IN JOYHURST STREET TO SILVER GLEN SHOPPING MALL, right into Joyhurst Street, right into Chatsworth Circle, left into Croftdene Drive, right into Silverglen Drive, direct into Bull-Bull Drive, left into Havenside Drive, left into Summerfield Road, left into Pelican Drive, left into Silverglen Drive, and proceed into Silverglen Shopping Mall and return along the forward route in reverse to Checkers in Joyhurst Street.
- 12.4 4. FROM CHECKERS CENTRE IN JOYHURST STREET IN CHATSWORTH, TO DURBAN:

From Checkers Centre in Joyhurst Street, Chatsworth, right into Main Street, left into Chatsdene Street, right into Florence Nightingale Drive, left into Higginson Highway, right into Crossmoor Drive, left into Moorcross Drive, left into Road 1124 up until the corner with Klaarwater Drive, and return along Road 1124, left into Moorcross Drive, into Arena Park Drive, right into Moorton Drive, left into Road 751, left into Road 701, right into 702, right into Road 502, left into Road 501, right into Arena Park Drive, left into Chatsworth Circle, right into Main Street, into Road 301, right into Woodhurst Drive, into Collier Avenue, right into Chatsworth Main Road, into Pelican Drive, left into Havenside Drive, right into Impala Drive, right into Higginson Highway, into Grimbys Road, left into South Coast Road, right into Southern Freeway, left into Moore Road, right into Warwick Avenue, right into Alice Street, right into Soldiers Way, right into Pine Street Rank No. 84 or alternatively into Albert Street, then left into Prince Edward Street into Rank 116 and return along Prince Alfred, into Smith Street, into Southern Freeway and return along the forward route in reverse.



LGKZNG06-2017-MAY

REGION: ALL

12.5 5. FROM CHECKERS CENTRE IN JOYHURST STREET IN CHATSWORTH, TO DURBAN:

From Checkers Centre in Joyhurst Street, Chatsworth, right into Main Street, left into Chatsdene Street, right into Florence Nightingale Drive, left into Higginson Highway, right into Crossmoor Drive, left into Moorcross Drive, left into Road 1124 up until the corner with Klaarwater Drive, and return along Road 1124, left into Moorcross Drive, into Arena Park Drive, right into Moorton Drive, left into Road 751, left into Road 701, right into 702, right into Road 502, left into Road 501, right into Arena Park Drive, left into Chatsworth Circle, right into Main Street, into Road 301, right into Woodhurst Drive, into Collier Avenue, right into Chatsworth Main Road, into Pelican Drive, left into Havenside Drive, right into Impala Drive, right into Higginson Highway, into Grimbys Road, left into South Coast Road, right into Southern Freeway, left into Moore Road, right into Warwick Avenue, right into Alice Street, right into Soldiers Way, right into Pine Street Rank No. 84 or alternatively into Albert Street, then left into Prince Edward Street into Rank 116 and return along Prince Alfred, into Smith Street, into Southern Freeway and return along the forward route in reverse.

12.6 RESTRICTIONS

- 1. Route 5 is limited 300 vehicles per day to be identified by the Taxi Association by means of an operational schedule which must be submitted to the Board and the Metro Police on a monthly basis or when a change occurs.
- 12.7 6. FROM RANK NO 80 AT R. K. KHANS HOSPITAL IN CHATSWORTH CIRCLE TO MOBENI HEIGHTS SHOPPING CENTRE IN IMPALA DRIVE, right into Chatsworth Circle, right into Florence Nightingale Drive, right into Westcliff Drive, direct into Pelican Drive, right into Havenside Drive, right into Impala Drive, into Mobeni Heights Shopping Centre and return along the forward route in reverse to R. K. Khan Hospital in Chatsworth Circle.
- 12.8
 7. FROM RANK NO. 80 AT R. K. KHANS HOSPITAL IN CHATSWORTH CIRCLE TO CHATSWORTH RIDGE CENTRE IN LINK ROAD, left into Chatsworth Circle, left into Croftdene Drive, right into Montdene Drive, left into Road 702, left into Road 701, right into Road 751, right into Moorton Drive, left into Arena Park Drive, direct into Moorcross Drive, right into Crossmoor Drive, left into Moorcross Drive, right into Klaarwater Road, right into Link Road, proceed to Chatsworth Ridge Centre and return along the forward route in reverse to R. K. Khans Hospital in Chatsworth Circle.
- 8. FROM RANK NO. 113 AT MONTFORD SHOPPING COMPLEX TO SEVEN TANKS, left into Road 701, right into Road 702, right into Road 704, right into Nature Reserve Road, proceed to Seven Tanks and return along the forward route in reverse to Rank No. 113 at Montford Shopping Complex.



LGKZNG06-2017-MAY **REGION: ALL**

Application Number: APP0088566

Applicant: B MADLALA ID NO. 5209090377088

Association: LINDELANI TAXI ASSOCIATION

2) Gazette Number: LGKZNG06-2017-MAY

4) **Applicant Address:**

12 ST TROPEZ SOUTH BEACH DURBAN KWAZULU NATAL

4000

5) Existing Licence Holder: MR MADLALA

ID NO. 4909235339080

Existing Licence Holder Address: 6)

A833 CONGELLA RD KWAMASHU, DURBAN KWA ZULU NATAL KWA-ZULU NATAL

4360

7) Type of application: DECEASED TRANSFER

9) Vehicle Type: NOT AVAILABLE

11) Region: GREATER NORTH

8) Operating Licence Number: LKNKZN0120231

10) 1 X 14 (SEATED) + 0 (STANDING)

12.1 FORWARD ROUTE

4. LINDELANI TO KWAMASHU STATION – TOWN CENTRE

From Lindelani Taxi Rank along the routes detailed above within Lindelani area, into Newlands Express Way, left into Mpangele Road, left into Malandela Road and proceed along Malandela Road to KwaMashu Main/Malandela Road Taxi Rank at the Town Centre direct and return along the same Route in reverse.



LGKZNG06-2017-MAY

REGION: ALL

12.2 APPROVED ROUTES LINDELANI TAXI ASSOCIATION

Route 1 LINDELANI TO DURBAN

1.1 FORWARD ROUTE

From an informal Rank (KwaNdlanzi), Lindelani on New Road, along New Road, left into Vxamu Avenue, OR, (right into Dukuza Street, left into Street No.106604), right into Street No.106487, along Street No.106487, turn right into Street No.106585, into Street No.106583, right into Ingcebo Drive, left into Newlands Express Way, right into Khangela Street, along Khangela Street, right into Newlands Express Way, left into Castlehill Drive, left into Hilldale Drive, right into Briardale Drive, right into Inanda Road (M21).

1.2 FORWARD ROUTE

From an informal Rank (KwaNdlanzi), Lindelani on New Road, along New Road, left into Newlands Express Way, turn right into an unnamed Road to the Quarry, along this road passing the Road to Emolweni Cemetry, continue until the Quarry and return along the same route to Newlands Express Way, turn right into Newlands Express Way, turn right into Dukuza Road, turn right into Newlands Express Way, left into Khangela Street, along Khangela Street, right into Newlands Express Way, left into Castlehill Drive, left into Hilldale Drive, right into Briardale Drive, right into Inanda Road (M21).

1.3 FORWARD ROUTE

From an informal Taxi Rank on Dukuza Street Lindelani near Newlands Express Way (dirt road), along Dukuza Street, into Vxamu Avenue, right into Street No.106487. along Street No.106487, turn right into Street No.106585, into Street No.106583, right into Ingcebo Drive, left into Newlands Express Way, right into Khangela Street, along Khangela Street, right into Newlands Express Way, left into Castlehill Drive, left into Hilldale Drive, right into Briardale Drive, right into Inanda Road (M21).

N.B. ALL THE ROUTES BELOW ORIGINATE FROM THE ABOVE STARTING POINTS.

ALTERNATE ROUTE: 1.4 FORWARD ROUTE

Inanda Road (m21), into Inanda Highway, back into Inanda Road (M21), into Sea Cow Lake Road, right into North Coast Road, into Umgeni Road (R102), into Soldiers Way, right into Pine Street into Field Street and proceed to Soldiers Way Taxi Rank, OR Field Street, left into Leopold Street, right into Warwick Avenue, left into Etna Lane proceeding to Warwick Avenue/Canongate Road Taxi Rank.

1.5 FORWARD ROUTE

Inanda Road (M21), into Inanda Highway, back into Inanda Road (M21), right into an on-ramp to the N2, left into New Umgeni Road (M19), along M19, right into Alpine Road (M10), into Brickfield Road, right into Randles Road, left into an on-ramp to the N3, Eastbound, along the N3, into Commercial Road, left into Field Street, and proceed to Soldiers Way Taxi Rank, OR along Field Street, left into Leopold Street, right into Warwick Avenue, left into Etna Lane and proceed to Warwick Avenue/Canongate Road Taxi Rank.

1.6 FORWARD ROUTE

Inanda Road (M21), into Inanda Highway, back into Inanda Road (M21), right into the on-ramp to the N2, along the N2, left into the N3 off-ramp, along the N3, into Commercial Road, left into Field Street and proceed to Soldiers Way, OR along Field Street, left into Leopold Street, right into Warwick Avenue, left into Etna Lane and proceed to Warwick Avenue/Cannongate Road Taxi Rank.



LGKZNG06-2017-MAY

REGION: ALL

12.3 LINDELANI TO POINT

FORWARD ROUTE 2

INANDA ROAD (M21), INTO INANDA HIGHWAY, BACK INTO INANDA ROAD (M21), INTO SEA COW LAKE ROAD, RIGHT ITNO NORTH COAST ROAD, INTO UMGENI ROAD, LEFT INTO ARGYLE ROAD, RIGHT INTO BRICKHILL ROAD, INTO POINT ROAD, RIGHT INTO BAY TERRACE, RIGHT INTO STANGER STREET, LEFT INTO ORDINANCE ROAD, LEFT INTO SOLDIERS WAY, RIGHT INTO QUEEN STREET, RIGHT INTO FIELD STREET, AND PROCEED TO SOLDIERS WAY TAXI RANK, OR, LEFT INTO LEOPOLD STREET, RIGHT INTO WARWICK AVENUE, LEFT INTO ETNA LANE AND PROCEED TO WARWICK AVENUE/CANONGATE TAXI RANK.

12.4 LINDELANI TO PINETOWN

FORWARD ROUTE 3

2 1

INANDA ROAD (M21), INTO INANDA HIGHWAY, BACK INTO INANDA ROAD (M21), RIGHT INTO THE ON-RAMP TO THE N2, RIGHT INTO UMGENI ROAD (M19), ALONG M19,, TURN RIGHT INTO BLAIR ATHOLL ROAD (M32), INTO SHEPSTONE ROAD (M32), OR LEFT INTO CHELSEA AVENUE. LEFT INTO ESCOM ROAD, RIGHT INTO ST. JOHN'S AVENUE, RIGHT INTO OLD MAIN ROAD, LEFT INTO CROMPTON ROAD, RIGHT INTO HILL STREET AND PROCEED TO THE END POINT DIRECT AND RETURN.

ALONG THE ABOVE ROUTES, INTO OLD MAIN ROAD, INTO RICHMOND ROAD, RIGHT INTO ALEXANDER ROAD, LEFT INTO ALBERT STREET, RIGHT INTO MALCOLM ROAD, RIGHT INTO CIRCUIT ROAD, INTO KYALAMI ROAD, RIGHT INTO HILLCLIMB ROAD, LEFT INTO TRAFFORD ROAD, RIGHT INTO ALEXANDER ROAD, TO THE END POINT ON ALEXANDER ROAD DIRECT AND RETURN.

12.5 LINDELANI TO KWAMASHU STATION -TOWN CENTRE

FORWARD ROUTE 4

ALONG THE ROUTES DETAILED ABOVE WITHIN LINDELANI AREA (A, B OR C), INTO NEWLANDS EXPRESS WAY, LEFT INTO MPANGELE ROAD, LEFT INTO MALANDELA ROAD AND PROCEED ALONG MALANDELA ROAD TO KWAMASHU MAIN/MALANDELA ROAD TAXI RANK AT THE TOWN CENTRE DIRECT AND RETURN ALONG THE SAME ROUTE IN REVERSE.



LGKZNG06-2017-MAY

REGION: ALL

12.6 ROUTE 1

LINDELANI TO DURBAN

FORWARD ROUTE A

FROM AN INFORMAL RANK (KWANDLANZI) ON NEW ROAD, ALONG NEW ROAD, LEFT INTO VXAMU AVENUE, OR, (RIGHT INTO DUKUZA STREET, LEFT INTO STREET NO.106604), RIGHT INTO STREET NO.106487, ALONG STREET NO.106487, TURN RIGHT INTO STREET NO.106585, INTO STREET NO.106583, RIGHT INTO INGCEBO DRIVE, LEFT INTO NEWLANDS EXPRESS WAY, RIGHT INTO KHANGELA STREET, ALONG KHANGELA STREET, RIGHT INTO NEWLANDS EXPRESS WAY, LEFT INTO CASTLEHILL DRIVE, LEFT INTO HILLDALE DRIVE, RIGHT INTO BRIARDALE DRIVE, RIGHT INTO INANDA ROAD (M21).

1 2

From an informal Rank (Kwandlanzi) Lindelani on New Road, along New Road, left into Newlands Express Way, turn right into an unnamed Road to the Quarry, along this road passing the Road to Emolweni Cemetery, continue until the Quarry and return along the same route to Newlands Express Way, turn right into Newlands Express Way, turn right into Dukuza Road, turn right into Newlands Express Way, left into Khangela Street, along Khangela Street, right into Newlands Express Way, left into Castlehill Drive, left into Hilldale Drive, right into Briadale Drive, right into Inanda Road (M21).

1.3 Forward Route From informal Taxi Rank on Dukuza Street Lindelani near Newlands Express Way (dirt road), along Dukuza Street, into Vxamu Avenue, right into Street No 106487, along Street No 106487, turn right into Street No 106585, into Street No 106583, right into Ingcebo Drive, left into Newlands Express Way, right into Khangela Street, along Khangela Street, right into Newlands Express Way, left into Castlehill Drive, left into Hilldale Drive, right into Briadale Drive, right into Inanda Road (21).

NB ALL THE ROUTES BELOW ORIGINATE FROM THE ABOVE STARTING POINTS.

ALTERNATE ROUTE: 1.4. FORWARD ROUTE

Inanda Road (M21), into Inanda Highway, back into Inanda Road (M21), into Sea CowaLake Road, right into North Coast Road, into Umgeni Road (R102), into Soldiers Way TaxiRank, or Field Street, left into Leopold Street, right into Warwick Avenue, left into Etna Lane proceeding to Warwick Avenue/Canongate Road Taxi Rank.

1.5

FORWARD ROUTE

Inanda Road (M21), into Inanda Highway, back into Inanda Road (M21), right into an on ramp to the N2, left into new Umgeni Road (M19), along M19, right into Alpine Road (M10), into Brickfield Road, right into Randles Road, left into an on ramp to the N3, Eastbound, along the N3, into Commercial Rao, left into Field Street, and proceed to Soldiers Way Taxi Rank, or along Field Street, left into Leopold Street, right into Warwick Avenue, left into Etna and proceed to Warwick Avenue/Canongate Road Taxi Rank.

1.6

FORWARD ROUTE

Inanda Road (21), into Inanda Highway, back into Inanda Road (M21), right into the on ramp to the N2, along the N2, left into N3 off-ramp, along the N3, into Commercial Road, left into Field Street and proceed to Soldiers Way, or along Field Street, left into Leopold Street, right into Warwick Avenue, left into Etna Lane and proceed to Warwick Avenue/Canongate Road Taxi Rank.

12.7 LINDELANI TO PHOENIX TAXI RANK

FORWARD ROUTE 3

INTO DUKUZA STREET, INTO VXAMU DRIVE, RIGHT INTO IHOLBHE DRIVE, RIGHT INTO ITHENDELE DRIVE, LEFT INTO NTUZUMA ACCESS ROAD, INTO INDUSTRIAL PARK ROAD, LEFT INTO PHOENIX HIGHWAY, RIGHT INTO PARTHENON STREET, LEFT AND PROCEED TO PHOENIX TAXI RANK DIRECT AND RETURN ALONG THE SAME ROUTE IN REVERSE.

12.8 N.B. ALL THE ROUTES BELOW (ROUTES 1-7) ORIGINATE FROM THE ABOVE ROUTES. A, B OR C.

FORWARD ROUTE 1A

INANDA ROAD (M21), INTO INANDA HIGHWAY, BACK INTO INANDA ROAD (M21) INTO SEA COW LAKE ROAD, RIGHT INTO NORTH COAST ROAD, INTO UMGENI ROAD, INTO SOLDIERS WAY, RIGHT INTO FIELD STREET AND PROCEED TO SOLDIERS WAY TAXI RANK, OR ALONG FIELD STREET, LEFT INTO LEOPOLD STREET, RIGHT INTO WARWICK AVENUE, LEFT INTO ETNA LANE PROCEEDING TO WARWICK AVENUE/CANONGATE ROAD TAXI RANK.



LGKZNG06-2017-MAY

REGION: ALL

12.9 RETURN ROUTE 1B

FROM SOLDIERS WAY TAXI RANK, RIGHT INTO FIELD STREET, INTO ALBERT STREET, INTO UMGENI ROAD (R102), INTO NORTH COAST ROAD, LEFT INTO SEA COW LAKE ROAD, INTO INANDA ROAD (M21), ALONG INANDA ROAD, INTO INANDA HIGHWAY AND CONTINUE AS PER THE RETURN ROUTES IN 1A OR 1C ABOVE.

ALTERNATIVELY

FROM SOLDIERS WAY TAXI RANK, RIGHT INTO FIELD STREET, LEFT INTO LEOPOLD STREET, ALONG LEOPOLD STREET, INTO CANONGATE ROAD, INTO THE N3, WESTBOUND, ALONG THE N3, INTO THE ON-RAMP TO THE N2, ALONG THE N2, LEFT INTO INANDA ROAD OFF-RAMP, LEFT INTO INANDA ROAD (M21), INTO INANDA HIGHWAY AND CONTINUEAS PER ANY OF THE ABOVE ROUTES.

12.10 FORWARD ROUTE

1.7 LINDELANI TO POINT

Inanda Road (M21), into Inanda Highway, back into Inanda Road (M21), into Sea Cow Lake Road, right into North Coast Road, into Umgeni Road(R102), left into Argyle Road, right into Brickhill Road, into Point, into Point Road, right into Bay Terrace, right into Stanger Street, left into Ordnance Road, left into Soldiers Way, right into Queen Street, right into Field Street, and proceed to Soldiers Way Taxi Rank, OR left into Leopold Street, right into Warwick Avenue, left into Etna Lane and proceed to Warwick Avenue/Canongate Road Taxi Rank.

12.11 FORWARD ROUTE

3. LINDELANI TO PHOENIX TAXI RANK

From Lindelani Taxi Rank on Dukuza Street, along Dukuza Street into Vxamu Drive, right into Ihobhe Drive, right into Ithendele Drive, left into Ntuzuma Access Road, into Industrial Park Road, left into Phoenix Highway, right into Parthenon Street, left and proceed to Phoenix Taxi Rank direct and return along the same route in reverse.



LGKZNG06-2017-MAY

REGION: ALL

Application Number: APP0088569

3) Applicant: B MADLALA ID NO. 5209090377088

Association: LINDELANI TAXI ASSOCIATION

Existing Licence Holder: MR MADLALA

ID NO. 4909235339080

Type of application: DECEASED TRANSFER

Vehicle Type: NOT AVAILABLE

11) Region: GREATER NORTH

2) Gazette Number: LGKZNG06-2017-MAY

4) **Applicant Address:**

12 ST TROPEZ SOUTH BEACH **DURBAN** KWAZULU NATAL

4000

6) **Existing Licence Holder Address:**

A833 CONGELLA RD KWAMASHU, DURBAN KWA ZULU NATAL KWA-ZULU NATAL 4360

8) Operating Licence Number: LKNKZN0120031

10) 1 X 14 (SEATED) + 0 (STANDING)



LGKZNG06-2017-MAY

REGION: ALL

12.1 APPROVED ROUTES LINDELANI TAXI ASSOCIATION

Route 1 LINDELANI TO DURBAN

1.1 FORWARD ROUTE

From an informal Rank (KwaNdlanzi), Lindelani on New Road, along New Road, left into Vxamu Avenue, OR, (right into Dukuza Street, left into Street No.106604), right into Street No.106487, along Street No.106487, turn right into Street No.106585, into Street No.106583, right into Ingcebo Drive, left into Newlands Express Way, right into Khangela Street, along Khangela Street, right into Newlands Express Way, left into Castlehill Drive, left into Hilldale Drive, right into Briardale Drive, right into Inanda Road (M21).

1.2 FORWARD ROUTE

From an informal Rank (KwaNdlanzi), Lindelani on New Road, along New Road, left into Newlands Express Way, turn right into an unnamed Road to the Quarry, along this road passing the Road to Emolweni Cemetry, continue until the Quarry and return along the same route to Newlands Express Way, turn right into Newlands Express Way, turn right into Newlands Express Way, left into Khangela Street, along Khangela Street, right into Newlands Express Way, left into Castlehill Drive, left into Hilldale Drive, right into Briardale Drive, right into Inanda Road (M21).

1.3 FORWARD ROUTE

From an informal Taxi Rank on Dukuza Street Lindelani near Newlands Express Way (dirt road), along Dukuza Street, into Vxamu Avenue, right into Street No.106487. along Street No.106487, turn right into Street No.106585, into Street No.106583, right into Ingcebo Drive, left into Newlands Express Way, right into Khangela Street, along Khangela Street, right into Newlands Express Way, left into Castlehill Drive, left into Hilldale Drive, right into Briardale Drive, right into Inanda Road (M21).

N.B. ALL THE ROUTES BELOW ORIGINATE FROM THE ABOVE STARTING POINTS.

ALTERNATE ROUTE: 1.4 FORWARD ROUTE

Inanda Road (m21), into Inanda Highway, back into Inanda Road (M21), into Sea Cow Lake Road, right into North Coast Road, into Umgeni Road (R102), into Soldiers Way, right into Pine Street into Field Street and proceed to Soldiers Way Taxi Rank, OR Field Street, left into Leopold Street, right into Warwick Avenue, left into Etna Lane proceeding to Warwick Avenue/Canongate Road Taxi Rank.

1.5 FORWARD ROUTE

Inanda Road (M21), into Inanda Highway, back into Inanda Road (M21), right into an on-ramp to the N2, left into New Umgeni Road (M19), along M19, right into Alpine Road (M10), into Brickfield Road, right into Randles Road, left into an on-ramp to the N3, Eastbound, along the N3, into Commercial Road, left into Field Street, and proceed to Soldiers Way Taxi Rank, OR along Field Street, left into Leopold Street, right into Warwick Avenue, left into Etna Lane and proceed to Warwick Avenue/Canongate Road Taxi Rank.

1.6 FORWARD ROUTE

Inanda Road (M21), into Inanda Highway, back into Inanda Road (M21), right into the on-ramp to the N2, along the N2, left into the N3 off-ramp, along the N3, into Commercial Road, left into Field Street and proceed to Soldiers Way, OR along Field Street, left into Leopold Street, right into Warwick Avenue, left into Etna Lane and proceed to Warwick Avenue/Cannongate Road Taxi Rank.



LGKZNG06-2017-MAY

REGION: ALL

12.2 LINDELANI TO POINT

FORWARD ROUTE 2

INANDA ROAD (M21), INTO INANDA HIGHWAY, BACK INTO INANDA ROAD (M21), INTO SEA COW LAKE ROAD, RIGHT ITNO NORTH COAST ROAD, INTO UMGENI ROAD, LEFT INTO ARGYLE ROAD, RIGHT INTO BRICKHILL ROAD, INTO POINT ROAD, RIGHT INTO BAY TERRACE, RIGHT INTO STANGER STREET, LEFT INTO ORDINANCE ROAD, LEFT INTO SOLDIERS WAY, RIGHT INTO QUEEN STREET, RIGHT INTO FIELD STREET, AND PROCEED TO SOLDIERS WAY TAXI RANK, OR, LEFT INTO LEOPOLD STREET, RIGHT INTO WARWICK AVENUE, LEFT INTO ETNA LANE AND PROCEED TO WARWICK AVENUE/CANONGATE TAXI RANK.

12.3 LINDELANI TO PINETOWN

FORWARD ROUTE 3

2 1

INANDA ROAD (M21), INTO INANDA HIGHWAY, BACK INTO INANDA ROAD (M21), RIGHT INTO THE ON-RAMP TO THE N2, RIGHT INTO UMGENI ROAD (M19), ALONG M19,, TURN RIGHT INTO BLAIR ATHOLL ROAD (M32), INTO SHEPSTONE ROAD (M32), OR LEFT INTO CHELSEA AVENUE. LEFT INTO ESCOM ROAD, RIGHT INTO ST. JOHN'S AVENUE, RIGHT INTO OLD MAIN ROAD, LEFT INTO CROMPTON ROAD, RIGHT INTO HILL STREET AND PROCEED TO THE END POINT DIRECT AND RETURN.

ALONG THE ABOVE ROUTES, INTO OLD MAIN ROAD, INTO RICHMOND ROAD, RIGHT INTO ALEXANDER ROAD, LEFT INTO ALBERT STREET, RIGHT INTO MALCOLM ROAD, RIGHT INTO CIRCUIT ROAD, INTO KYALAMI ROAD, RIGHT INTO HILLCLIMB ROAD, LEFT INTO TRAFFORD ROAD, RIGHT INTO ALEXANDER ROAD, TO THE END POINT ON ALEXANDER ROAD DIRECT AND RETURN.



LGKZNG06-2017-MAY

REGION: ALL

12.4 ROUTE 1

LINDELANI TO DURBAN FORWARD ROUTE A

FROM AN INFORMAL RANK (KWANDLANZI) ON NEW ROAD, ALONG NEW ROAD, LEFT INTO VXAMU AVENUE, OR, (RIGHT INTO DUKUZA STREET, LEFT INTO STREET NO.106604), RIGHT INTO STREET NO.106487, ALONG STREET NO.106487, TURN RIGHT INTO STREET NO.106585, INTO STREET NO.106583, RIGHT INTO INGCEBO DRIVE, LEFT INTO NEWLANDS EXPRESS WAY, RIGHT INTO KHANGELA STREET, ALONG KHANGELA STREET, RIGHT INTO NEWLANDS EXPRESS WAY, LEFT INTO CASTLEHILL DRIVE, LEFT INTO HILLDALE DRIVE, RIGHT INTO BRIARDALE DRIVE, RIGHT INTO INANDA ROAD (M21).

12

From an informal Rank (Kwandlanzi) Lindelani on New Road, along New Road, left into Newlands Express Way, turn right into an unnamed Road to the Quarry, along this road passing the Road to Emolweni Cemetery, continue until the Quarry and return along the same route to Newlands Express Way, turn right into Newlands Express Way, turn right into Dukuza Road, turn right into Newlands Express Way, left into Khangela Street, along Khangela Street, right into Newlands Express Way, left into Castlehill Drive, left into Hilldale Drive, right into Briadale Drive, right into Inanda Road (M21).

1.3 Forward Route From informal Taxi Rank on Dukuza Street Lindelani near Newlands Express Way (dirt road), along Dukuza Street, into Vxamu Avenue, right into Street No 106487, along Street No 106487, turn right into Street No 106585, into Street No 106583, right into Ingcebo Drive, left into Newlands Express Way, right into Khangela Street, along Khangela Street, right into Newlands Express Way, left into Castlehill Drive, left into Hilldale Drive, right into Briadale Drive, right into Inanda Road (21).

NB ALL THE ROUTES BELOW ORIGINATE FROM THE ABOVE STARTING POINTS.

ALTERNATE ROUTE: 1.4. FORWARD ROUTE

Inanda Road (M21), into Inanda Highway, back into Inanda Road (M21), into Sea CowaLake Road, right into North Coast Road, into Umgeni Road (R102), into Soldiers Way TaxiRank, or Field Street, left into Leopold Street, right into Warwick Avenue, left into Etna Lane proceeding to Warwick Avenue/Canongate Road Taxi Rank.

1.5

FORWARD ROUTE

Inanda Road (M21), into Inanda Highway, back into Inanda Road (M21), right into an on ramp to the N2, left into new Umgeni Road (M19), along M19, right into Alpine Road (M10), into Brickfield Road, right into Randles Road, left into an on ramp to the N3, Eastbound, along the N3, into Commercial Rao, left into Field Street, and proceed to Soldiers Way Taxi Rank, or along Field Street, left into Leopold Street, right into Warwick Avenue, left into Etna and proceed to Warwick Avenue/Canongate Road Taxi Rank.

1.6

FORWARD ROUTE

Inanda Road (21), into Inanda Highway, back into Inanda Road (M21), right into the on ramp to the N2, along the N2, left into N3 off-ramp, along the N3, into Commercial Road, left into Field Street and proceed to Soldiers Way, or along Field Street, left into Leopold Street, right into Warwick Avenue, left into Etna Lane and proceed to Warwick Avenue/Canongate Road Taxi Rank.

12.5 LINDELANI TO PHOENIX TAXI RANK

FORWARD ROUTE 3

INTO DUKUZA STREET, INTO VXAMU DRIVE, RIGHT INTO IHOLBHE DRIVE, RIGHT INTO ITHENDELE DRIVE, LEFT INTO NTUZUMA ACCESS ROAD, INTO INDUSTRIAL PARK ROAD, LEFT INTO PHOENIX HIGHWAY, RIGHT INTO PARTHENON STREET, LEFT AND PROCEED TO PHOENIX TAXI RANK DIRECT AND RETURN ALONG THE SAME ROUTE IN REVERSE.

12.6 N.B. ALL THE ROUTES BELOW (ROUTES 1-7) ORIGINATE FROM THE ABOVE ROUTES. A, B OR C.

FORWARD ROUTE 1A

INANDA ROAD (M21), INTO INANDA HIGHWAY, BACK INTO INANDA ROAD (M21) INTO SEA COW LAKE ROAD, RIGHT INTO NORTH COAST ROAD, INTO UMGENI ROAD, INTO SOLDIERS WAY, RIGHT INTO FIELD STREET AND PROCEED TO SOLDIERS WAY TAXI RANK, OR ALONG FIELD STREET, LEFT INTO LEOPOLD STREET, RIGHT INTO WARWICK AVENUE, LEFT INTO ETNA LANE PROCEEDING TO WARWICK AVENUE/CANONGATE ROAD TAXI RANK.



LGKZNG06-2017-MAY

REGION: ALL

12.7 RETURN ROUTE (1.4)

7.1. DURBAN TO LINDELANI

From Canongate Road /Warwick Avenue Taxi Rank, right into Etna Lane, left into Warwick Avenue, right into Alice Street, left into Albert Street, into Umgeni Road, along Umgeni Road, into North Coast Road, left into Sea Cow Lake Road, into Inanda Road (M21), into Inanda Highway, left into Newlands West Drive, along Newlands West Drive, right into Castlehill Drive, left into Newlands Express Way and proceed to Lindelani using either Route 1.1,1.2,or 1.3 above in reverse direction.

7.2 ALTERNATIVELY

Inanda Road (M21), left into Briadale Drive, left into Hilldale Drive, right into Castlehill Drive, right into Newlands Express Way and proved to Lindelani using any of routes 1.1, 1.2 or 1.3 in reverse.

12.8 RETURN ROUTE (1.6)

7.3

From Canongate Road/Warwick Avenue Taxi Rank, right into Etna Lane, left into Warwick Avenue, right into Alice Street, right into Alice Street, right into Market Road, right into Leopold Street, into Canongate Road, into the Western Freeway (N3), into the on- ramp to the N2, along the N2, left into the off-ramp to Inanda Road, left into Inanda Road (M21, into Inanda Highway, and proceed as per the return Route 7.1 and alternative route 7.2 above.

12.9 RETURN ROUTE 1B

FROM SOLDIERS WAY TAXI RANK, RIGHT INTO FIELD STREET, INTO ALBERT STREET, INTO UMGENI ROAD (R102), INTO NORTH COAST ROAD, LEFT INTO SEA COW LAKE ROAD, INTO INANDA ROAD (M21), ALONG INANDA ROAD, INTO INANDA HIGHWAY AND CONTINUE AS PER THE RETURN ROUTES IN 1A OR 1C ABOVE.

ALTERNATIVELY

FROM SOLDIERS WAY TAXI RANK, RIGHT INTO FIELD STREET, LEFT INTO LEOPOLD STREET, ALONG LEOPOLD STREET, INTO CANONGATE ROAD, INTO THE N3, WESTBOUND, ALONG THE N3, INTO THE ON-RAMP TO THE N2, ALONG THE N2, LEFT INTO INANDA ROAD OFF-RAMP, LEFT INTO INANDA ROAD (M21), INTO INANDA HIGHWAY AND CONTINUEAS PER ANY OF THE ABOVE ROUTES.

12.10 ALTERNATIVELY

7.5

From Soldiers Way Taxi Rank, right into Field Street, left into Leopold Street, along Leopold Street, into Cannongate Road, into the N3, Westbound, along the N3, into the on- ramp to the N2, along the N2, left into Inanda Road off ramp, left into Inanda Road (m21), into Inanda Highway and continue as per any of the above routes.

12.11 FORWARD ROUTE

1.7 LINDELANI TO POINT

Inanda Road (M21), into Inanda Highway, back into Inanda Road (M21), into Sea Cow Lake Road, right into North Coast Road, into Umgeni Road(R102), left into Argyle Road, right into Brickhill Road, into Point, into Point Road, right into Bay Terrace, right into Stanger Street, left into Ordnance Road, left into Soldiers Way, right into Queen Street, right into Field Street, and proceed to Soldiers Way Taxi Rank, OR left into Leopold Street, right into Warwick Avenue, left into Etna Lane and proceed to Warwick Avenue/Canongate Road Taxi Rank.

12.12 FORWARD ROUTE

3. LINDELANI TO PHOENIX TAXI RANK

From Lindelani Taxi Rank on Dukuza Street, along Dukuza Street into Vxamu Drive, right into Ihobhe Drive, right into Ithendele Drive, left into Ntuzuma Access Road, into Industrial Park Road, left into Phoenix Highway, right into Parthenon Street, left and proceed to Phoenix Taxi Rank direct and return along the same route in reverse.



LGKZNG06-2017-MAY

REGION: ALL

12.13 FORWARD ROUTE

5. LINDELANI TO UMHLANGA

5.1. From Lindelani Taxi Rank, along the routes described in above, into Newlands Express Way, left into Mpangele Road, along Mpangele Road, left into Malandela Road, along Malandela Road, right into the on-ramp to KwaMashu Highway (M25), along M25 into R102, left into Rinaldo Road, left into Umhlanga Rocks Drive, along Umhlanga Rocks Drive (M12), into Lighthouse Road, left into Tanager Way and proceed to an approved Taxi Rank on Tanager Way direct and return along the same route in reverse.

ALTERNATE 2

5.2. KwaMashu Highway (M25), left into the on-ramp to the National Route (N2), along the N2, left into the offramp to M41, right into M41, along M41, left into Umhlanga Rocks Drive off-ramp, turn left into Umhlanga Rocks Drive, along Umhlanga Rocks Drive, turn right into Lighthouse Road, left into Tanager Way and proceed to the approved Taxi Rank on Tanager Way direct and return along the same route in reverse.

12.14 RETURN ROUTE (1.5)

7.4. From Soldiers Way Taxi Rank, right into Field Street, into Albert Street, into Umgeni Road (R102), into North Coast Road, left into Sea Cow Lake Road, into Inanda Road (21), along Inanda Road, into Inanda Highway and continue as per the return routes in 7.1 or 7.3 above.



LGKZNG06-2017-MAY

REGION: ALL

1) Application Number: APP0088571

3) Applicant: B MADLALA ID NO. 5209090377088

Association: LINDELANI TAXI ASSOCIATION

5) Existing Licence Holder: MR MADLALA

ID NO. 4909235339080

2) Gazette Number: LGKZNG06-2017-MAY

4) Applicant Address: 12 ST TROPEZ SOUTH BEACH DURBAN

> KWAZULU NATAL 4000

6) Existing Licence Holder Address:

A 2266 LINDELANI KWAMASHU DURBAN KWA-ZULU NATAL 4060

Type of application: DECEASED TRANSFER AND NEW 8)
 OPERATING LICENCE

OPERATING LICENCE

9) Vehicle Type: MINIBUS

Operating Licence Number:

LGKZN1403000067

10) 1 X 15 (SEATED) + 0 (STANDING)

11) Region: GREATER NORTH

12.1 FROM AN INFORMAL RANK (KWANDLANZI) ON NEW ROAD, ALONG NEW ROAD, LEFT INTO VXAMU AVENUE, OR, (RIGHT INTO DUKUZA STREÉT, LEFT INTO STREET NO 106604), RIGHT INTO STREET NO 106487, ALONG STREET NO 106487, TURN RIGHT INTO STREET NO 106585, INTO STREET NO.106583, RIGHT INTO INGCEBO DRIVE, LEFT INTO NEWLANDS EXPRESS WAY, RIGHT INTO KHANGELA STREET, ALONG KHANGELA STREET, RIGHT INTO NEWLANDS EXPRESS WAY, LEFT INTO CASTLEHILL DRIVE, LEFT INTO HILLDALE DRIVE, RIGHT INTO BRIARDALE DRIVE, RIGHT INTO INANDA ROAD (M21).FROM AN INFORMAL RANK (KWANDLANZI) LINDELANI ON NEW ROAD, ALONG NEW ROAD, LEFT INTO NEWLANDS EXPRESS WAY, TURN RIGHT INTO AN UNNAMED ROAD TO THE QUARRY, ALONG THIS ROAD PASSING THE ROAD TO EMOLWENI CEMETERY, CONTINUE UNTIL THE QUARRY AND RETURN ALONG THE SAME ROUTE TO NEWLANDS EXPRESS WAY, TURN RIGHT INTO NEWLANDS EXPRESS WAY, TURN RIGHT INTO DUKUZA ROAD, TURN RIGHT INTO NEWLANDS EXPRESS WAY, LEFT INTO KHANGELA STREET, ALONG KHANGELA STREET, RIGHT INTO NEWLANDS EXPRESS WAY, LEFT INTO CASTLEHILL DRIVE, LEFT INTO HILLDALE DRIVE, RIGHT INTO BRIADALE DRIVE, RIGHT INTO INANDA ROAD (M21).1.3 FORWARD ROUTE FROM INFORMAL TAXI RANK ON DUKUZA STREET LINDELANI NEAR NEWLANDS EXPRESS WAY (DIRT ROAD), ALONG DUKUZA STREET, INTO VXAMU AVENUE, RIGHT INTO STREET NO 106487, ALONG STREET NO 106487, TURN RIGHT INTO STREET NO 106585, INTO STREET NO 106583, RIGHT INTO INGCEBO DRIVE, LEFT INTO NEWLANDS EXPRESS WAY, RIGHT INTO KHANGELA STREET, ALONG KHANGELA STREET, RIGHT INTO NEWLANDS EXPRESS WAY LEFT INTO CASTLEHILL DRIVE, LEFT INTO HILLDALE DRIVE, RIGHT INTO BRIADALE DRIVE, RIGHT INTO INANDA ROAD (21).

NB ALL THE ROUTES BELOW ORIGINATE FROM THE ABOVE STARTING POINTS.

ALTERNATE ROUTE:

FORWARD ROUTE

INANDA ROAD (M21), INTO INANDA HIGHWAY, BACK INTO INANDA ROAD (M21), INTO SEA COWA LAKE ROAD, RIGHT INTO NORTH COAST ROAD, INTO UMGENI ROAD (R102), INTO SOLDIERS WAY TAXI RANK, OR FIELD STREET, LEFT INTO LEOPOLD STREET, RIGHT INTO WARWICK AVENUE, LEFT INTO ETNA LANE PROCEEDING TO WARWICK AVENUE/CANONGATE ROAD TAXI RANK.
FORWARD ROUTE

INANDA ROAD (M21), INTO INANDA HIGHWAY, BACK INTO INANDA ROAD (M21), RIGHT INTO AN ON RAMP TO THE N2, LEFT INTO NEW UMGENI ROAD (M19), ALONG M19, RIGHT INTO ALPINE ROAD (M10), INTO BRICKFIELD ROAD, RIGHT INTO RANDLES ROAD, LEFT INTO AN ON RAMP TO THE N3, EASTBOUND, ALONG THE N3, INTO COMMERCIAL RAO, LEFT INTO FIELD STREET, AND PROCEED TO SOLDIERS WAY TAXI RANK, OR ALONG FIELD STREET, LEFT INTO LEOPO.

12.2 FROM LINDELANI TAXI RANK, ALONG THE ROUTES DESCRIBED IN ABOVE, INTO NEWLANDS EXPRESS WAY, LEFT INTO MPANGELE ROAD, ALONG MPANGELE ROAD, LEFT INTO MALANDELA ROAD, ALONG MALANDELA ROAD, RIGHT INTO THE ON-RAMP TO KWAMASHU HIGHWAY (M25), ALONG M25 INTO R102, LEFT INTO RINALDO ROAD, LEFT INTO UMHLANGA ROCKS DRIVE, ALONG UMHLANGA ROCKS DRIVE (M12), INTO LIGHTHOUSE ROAD, LEFT INTO TANAGER WAY AND PROCEED TO AN APPROVED TAXI RANK ON TANAGER WAY DIRECT AND RETURN ALONG THE SAME ROUTE IN REVERSE ALTERNATE

KWAMASHU HIGHWAY (M25), LEFT INTO THE ON-RAMP TO THE NATIONAL ROUTE (N2), ALONG THE N2, LEFT INTO THE OFF-RAMP TO M41, RIGHT INTO M41, ALONG M41, LEFT INTO UMHLANGA ROCKS DRIVE OFF-RAMP, TURN LEFT INTO UMHLANGA ROCKS DRIVE, ALONG UMHLANGA ROCKS DRIVE, TURN RIGHT INTO LIGHTHOUSE ROAD, LEFT INTO TANAGER WAY AND PROCEED TO THE APPROVED TAXI RANK ON TANAGER WAY DIRECT AND RETURN ALONG THE SAME ROUTE IN REVERSE.



LGKZNG06-2017-MAY

REGION: ALL

12.3 LINDELANI TO DURBAN.

1.1 FROM AN INFORMAL RANK (KWANDLANZI), LINDELANI ON NEW ROAD, ALONG NEW ROAD, LEFT INTO VXAMU AVENUE, OR, (RIGHT INTO DUKUZA STREET, LEFT INTO STREET NO.106604), RIGHT INTO STREET NO.106487, ALONG STREET NO.106487, TURN RIGHT INTO STREET NO.106588, INTO STREET NO.106583, RIGHT INTO INGCEBO DRIVE, LEFT INTO NEWLANDS EXPRESS WAY, RIGHT INTO KHANGELA STREET, ALONG KHANGELA STREET, RIGHT INTO NEWLANDS EXPRESS WAY, LEFT INTO CASTLEHILL DRIVE, LEFT INTO HILLDALE DRIVE, RIGHT INTO BRIARDALE DRIVE, RIGHT INTO INANDA IROAD (M21).

1.2 FROM AN INFORMAL RANK (KWANDLANZI), LINDELANI ON NEW ROAD, ALONG NEW ROAD, LEFT INTO NEWLANDS EXPRESS WAY, TURN RIGHT INTO AN UNNAMED ROAD TO THE QUARRY, ALONG THIS ROAD PASSING THE ROAD TO EMOLWENI CEMETRY, CONTINUE UNTIL THE QUARRY AND RETURN ALONG THE SAME ROUTE TO NEWLANDS EXPRESS WAY, TURN RIGHT INTO NEWLANDS EXPRESS WAY, TURN RIGHT INTO DUKUZA ROAD, TURN RIGHT INTO NEWLANDS EXPRESS WAY, LEFT INTO KHANGELA STREET, ALONG KHANGELA STREET, RIGHT INTO NEWLANDS EXPRESS WAY, LEFT INTO CASTLEHILL DRIVE, LEFT INTO HILLDALE DRIVE, RIGHT INTO BRIARDALE DRIVE, RIGHT INTO INANDA ROAD (M21).

1.3 FROM AN INFORMAL TAXI RANK ON DUKUZA STREET LINDELANI NEAR NEWLANDS EXPRESS WAY (DIRT ROAD), ALONG DUKUZA STREET, INTO VXAMU AVENUE, RIGHT INTO STREET NO.106487. ALONG STREET NO.106487, TURN RIGHT INTO STREET NO.106585, INTO STREET NO.106583, RIGHT INTO INGCEBO DRIVE, LEFT INTO NEWLANDS EXPRESS WAY, RIGHT INTO KHANGELA STREET, ALONG KHANGELA STREET, RIGHT INTO NEWLANDS EXPRESS WAY, LEFT INTO CASTLEHILL DRIVE, LEFT INTO HILLDALE DRIVE, RIGHT INTO BRIARDALE DRIVE, RIGHT INTO INANDA ROAD (M21).

N.B. ALL THE ROUTES BELOW ORIGINATE FROM THE ABOVE STARTING POINTS.

ALTERNATE ROUTE: 1.4 FORWARD ROUTE INANDA ROAD (M21), INTO INANDA HIGHWAY, BACK INTO INANDA ROAD (M21), INTO SEA COW LAKE ROAD, RIGHT INTO NORTH COAST ROAD, INTO UMGENI ROAD (R102), INTO SOLDIERS WAY, RIGHT INTO PINE STREET INTO FIELD STREET AND PROCEED TO SOLDIERS WAY TAXI RANK, OR FIELD STREET, LEFT INTO LEOPOLD STREET, RIGHT INTO WARWICK AVENUE, LEFT INTO ETNA LANE PROCEEDING TO WARWICK AVENUE/CANONGATE ROAD TAXI RANK.

1.5 FROM INANDA ROAD (M21), INTO INANDA HIGHWAY, BACK INTO INANDA ROAD (M21), RIGHT INTO AN ON-RAMP TO THE N2, LEFT INTO NEW UMGENI ROAD (M19), ALONG M19, RIGHT INTO ALPINE ROAD (M10), INTO BRICKFIELD ROAD, RIGHT INTO RANDLES ROAD, LEFT INTO AN ON-RAMP.

12.4 LINDELANI TO POINT

FROM INANDA ROAD (M21), INTO INANDA HIGHWAY, BACK INTO INANDA ROAD (M21), INTO SEA COW LAKE ROAD, RIGHT ITNO NORTH COAST ROAD, INTO UMGENI ROAD, LEFT INTO ARGYLE ROAD, RIGHT INTO BRICKHILL ROAD, INTO POINT ROAD, RIGHT INTO BAY TERRACE, RIGHT INTO STANGER STREET, LEFT INTO ORDINANCE ROAD, LEFT INTO SOLDIERS WAY, RIGHT INTO QUEEN STREET, RIGHT INTO FIELD STREET, AND PROCEED TO SOLDIERS WAY TAXI RANK, OR, LEFT INTO LEOPOLD STREET, RIGHT INTO WARWICK AVENUE, LEFT INTO ETNA LANE AND PROCEED TO WARWICK AVENUE/CANONGATE TAXI RANK.

12.5 LINDELANI TO UMHLANGA

ALONG THE ROUTES DESCRIBED IN (A, B OR C) ABOVE, INTO NEWLANDE EXPRESS WAY, LEFT INTO MPANGELE ROAD, ALONG MPANGELE ROAD, LEFT INTO MALANDELA ROAD, ALONG MALANDELA ROAD, RIGHT INTO THE ON-RAMP TO KWAMASHU HIGHWAY (M25), ALONG M25 INTO R102, LEFT INTO RINALDO ROAD, LEFT INTO UMHLANGA ROCKS DRIVE (M12), INTO LIGHTHOUSE ROAD TO AN APPROVED TAXI RANK ON TANAGER WAY.

ALTERNATIVE ROUTE.

FROM KWAMASHU HIGHWAY (M25), LEFT INTO THE ON-RAMP TO THE NATIONAL ROUTE (N2), ALONG THE N2, LEFT INTO THE OFF-RAMP TO M41, RIGHT ITNO M41, ALONG M41, LEFT INTO UMHLANGA ROCKS DRIVE OFF-RAMP, TURN LEFT INTO UMHLANGA ROCKS DRIVE, ALONG UMHLANGA ROCKS DRIVE, TURN RIGHT INTO LIGHTHOUSE ROAD, LEFT INTO TANAGER WAY AND PROCEED TO THE END POINT ON TANAGER WAY DIRECT AND RETURN ALONG THE SAME ROUTE IN REVERSE.

12.6



GAZETTE

LGKZNG06-2017-MAY

REGION: ALL

FORWARD ROUTE 3 INTO DUKUZA STREET, INTO VXAMU DRIVE, RIGHT INTO IHOLBHE DRIVE, RIGHT INTO ITHENDELE DRIVE, LEFT INTO NTUZUMA ACCESS ROAD, INTO INDUSTRIAL PARK ROAD, LEFT ONTO PHOENIX HIGHWAY, RIGHT INTO PARTHENON STREET, LEFT AND PROCEED TO PHOENIX TAXI RANK DIRECT AND RETURN ALONG THE SAME ROUTE IN REVERSE.



LGKZNG06-2017-MAY

REGION: ALL

Application Number: APP0088573

Applicant: B MADLALA ID NO. 5209090377088

Association: LINDELANI TAXI ASSOCIATION

5) Existing Licence Holder: MR MADLALA

ID NO. 4909235339080

2) Gazette Number: LGKZNG06-2017-MAY

4) **Applicant Address:** 12 ST TROPEZ SOUTH BEACH **DURBAN**

KWAZULU NATAL

4000

6) **Existing Licence Holder Address:**

A833 CONGELLA RD KWAMASHU, DURBAN KWA ZULU NATAL KWA-ZULU NATAL

4360

Type of application: DECEASED TRANSFER AND NEW 8)

OPERATING LICENCE

9) Vehicle Type: MINIBUS

11) Region: GREATER NORTH

Operating Licence Number: LKNKZN0147515

1 X 14 (SEATED) + 0 (STANDING)



LGKZNG06-2017-MAY

REGION: ALL

12.1 APPROVED ROUTES LINDELANI TAXI ASSOCIATION

Route 1 LINDELANI TO DURBAN

1.1 FORWARD ROUTE

From an informal Rank (KwaNdlanzi), Lindelani on New Road, along New Road, left into Vxamu Avenue, OR, (right into Dukuza Street, left into Street No.106604), right into Street No.106487, along Street No.106487, turn right into Street No.106585, into Street No.106583, right into Ingcebo Drive, left into Newlands Express Way, right into Khangela Street, along Khangela Street, right into Newlands Express Way, left into Castlehill Drive, left into Hilldale Drive, right into Briardale Drive, right into Inanda Road (M21).

1.2 FORWARD ROUTE

From an informal Rank (KwaNdlanzi), Lindelani on New Road, along New Road, left into Newlands Express Way, turn right into an unnamed Road to the Quarry, along this road passing the Road to Emolweni Cemetry, continue until the Quarry and return along the same route to Newlands Express Way, turn right into Newlands Express Way, turn right into Dukuza Road, turn right into Newlands Express Way, left into Khangela Street, along Khangela Street, right into Newlands Express Way, left into Castlehill Drive, left into Hilldale Drive, right into Briardale Drive, right into Inanda Road (M21).

1.3 FORWARD ROUTE

From an informal Taxi Rank on Dukuza Street Lindelani near Newlands Express Way (dirt road), along Dukuza Street, into Vxamu Avenue, right into Street No.106487. along Street No.106487, turn right into Street No.106585, into Street No.106583, right into Ingcebo Drive, left into Newlands Express Way, right into Khangela Street, along Khangela Street, right into Newlands Express Way, left into Castlehill Drive, left into Hilldale Drive, right into Briardale Drive, right into Inanda Road (M21).

N.B. ALL THE ROUTES BELOW ORIGINATE FROM THE ABOVE STARTING POINTS.

ALTERNATE ROUTE: 1.4 FORWARD ROUTE

Inanda Road (m21), into Inanda Highway, back into Inanda Road (M21), into Sea Cow Lake Road, right into North Coast Road, into Umgeni Road (R102), into Soldiers Way, right into Pine Street into Field Street and proceed to Soldiers Way Taxi Rank, OR Field Street, left into Leopold Street, right into Warwick Avenue, left into Etna Lane proceeding to Warwick Avenue/Canongate Road Taxi Rank.

1.5 FORWARD ROUTE

Inanda Road (M21), into Inanda Highway, back into Inanda Road (M21), right into an on-ramp to the N2, left into New Umgeni Road (M19), along M19, right into Alpine Road (M10), into Brickfield Road, right into Randles Road, left into an on-ramp to the N3, Eastbound, along the N3, into Commercial Road, left into Field Street, and proceed to Soldiers Way Taxi Rank, OR along Field Street, left into Leopold Street, right into Warwick Avenue, left into Etna Lane and proceed to Warwick Avenue/Canongate Road Taxi Rank.

1.6 FORWARD ROUTE

Inanda Road (M21), into Inanda Highway, back into Inanda Road (M21), right into the on-ramp to the N2, along the N2, left into the N3 off-ramp, along the N3, into Commercial Road, left into Field Street and proceed to Soldiers Way, OR along Field Street, left into Leopold Street, right into Warwick Avenue, left into Etna Lane and proceed to Warwick Avenue/Cannongate Road Taxi Rank.



LGKZNG06-2017-MAY

REGION: ALL

12.2 ROUTE 1

LINDELANI TO DURBAN FORWARD ROUTE A

FROM AN INFORMAL RANK (KWANDLANZI) ON NEW ROAD, ALONG NEW ROAD, LEFT INTO VXAMU AVENUE, OR, (RIGHT INTO DUKUZA STREET, LEFT INTO STREET NO.106604), RIGHT INTO STREET NO.106487, ALONG STREET NO.106487, TURN RIGHT INTO STREET NO.106585, INTO STREET NO.106583, RIGHT INTO INGCEBO DRIVE, LEFT INTO NEWLANDS EXPRESS WAY, RIGHT INTO KHANGELA STREET, ALONG KHANGELA STREET, RIGHT INTO NEWLANDS EXPRESS WAY, LEFT INTO CASTLEHILL DRIVE, LEFT INTO HILLDALE DRIVE, RIGHT INTO BRIARDALE DRIVE, RIGHT INTO INANDA ROAD (M21).

1 2

From an informal Rank (Kwandlanzi) Lindelani on New Road, along New Road, left into Newlands Express Way, turn right into an unnamed Road to the Quarry, along this road passing the Road to Emolweni Cemetery, continue until the Quarry and return along the same route to Newlands Express Way, turn right into Newlands Express Way, turn right into Dukuza Road, turn right into Newlands Express Way, left into Khangela Street, along Khangela Street, right into Newlands Express Way, left into Castlehill Drive, left into Hilldale Drive, right into Briadale Drive, right into Inanda Road (M21).

1.3 Forward Route From informal Taxi Rank on Dukuza Street Lindelani near Newlands Express Way (dirt road), along Dukuza Street, into Vxamu Avenue, right into Street No 106487, along Street No 106487, turn right into Street No 106585, into Street No 106583, right into Ingcebo Drive, left into Newlands Express Way, right into Khangela Street, along Khangela Street, right into Newlands Express Way, left into Castlehill Drive, left into Hilldale Drive, right into Briadale Drive, right into Inanda Road (21).

NB ALL THE ROUTES BELOW ORIGINATE FROM THE ABOVE STARTING POINTS.

ALTERNATE ROUTE: 1.4. FORWARD ROUTE

Inanda Road (M21), into Inanda Highway, back into Inanda Road (M21), into Sea CowaLake Road, right into North Coast Road, into Umgeni Road (R102), into Soldiers Way TaxiRank, or Field Street, left into Leopold Street, right into Warwick Avenue, left into Etna Lane proceeding to Warwick Avenue/Canongate Road Taxi Rank.

1.5

FORWARD ROUTE

Inanda Road (M21), into Inanda Highway, back into Inanda Road (M21), right into an on ramp to the N2, left into new Umgeni Road (M19), along M19, right into Alpine Road (M10), into Brickfield Road, right into Randles Road, left into an on ramp to the N3, Eastbound, along the N3, into Commercial Rao, left into Field Street, and proceed to Soldiers Way Taxi Rank, or along Field Street, left into Leopold Street, right into Warwick Avenue, left into Etna and proceed to Warwick Avenue/Canongate Road Taxi Rank.

1.6

FORWARD ROUTE

Inanda Road (21), into Inanda Highway, back into Inanda Road (M21), right into the on ramp to the N2, along the N2, left into N3 off-ramp, along the N3, into Commercial Road, left into Field Street and proceed to Soldiers Way, or along Field Street, left into Leopold Street, right into Warwick Avenue, left into Etna Lane and proceed to Warwick Avenue/Canongate Road Taxi Rank.

12.3 LINDELANI TO UMHLANGA

FORWARD ROUTE 5

ALONG THE ROUTES DISCRIBED IN (A, B OR C) ABOVE, INTO NEWLANDE EXPRESS WAY, LEFT INTO MPANGELE ROAD, ALONG MPANGELE ROAD, LEFT INTO MALANDELA ROAD, ALONG MALANDELA ROAD, RIGHT INTO THE ON-RAMP TO KWAMASHU HIGHWAY (M25), ALONG M25 INTO R102, LEFT INTO RINALDO ROAD, LEFT INTO UMHLANGA ROCKS DRIVE (M12), INTO LIGHTHOUSE ROAD TO AN APPROVED TAXI RANK ON TANAGER WAY.

ALTERNATIVE ROUTE

KWAMASHU HIGHWAY (M25), LEFT INTO THE ON-RAMP TO THE NATIONAL ROUTE (N2), ALONG THE N2, LEFT INTO THE OFF-RAMP TO M41, RIGHT ITNO M41, ALONG M41, LEFT INTO UMHLANGA ROCKS DRIVE OFF-RAMP, TURN LEFT INTO UMHLANGA ROCKS DRIVE, ALONG UMHLANGA ROCKS DRIVE, TURN RIGHT INTO LIGHTHOUSE ROAD, LEFT INTO TANAGER WAY AND PROCEED TO THE END POINT ON TANAGER WAY DIRECT AND RETURN ALONG THE SAME ROUTE IN REVERSE.



LGKZNG06-2017-MAY

REGION: ALL

12.4 LINDELANI TO PHOENIX TAXI RANK

FORWARD ROUTE 3

INTO DUKUZA STREET, INTO VXAMU DRIVE, RIGHT INTO IHOLBHE DRIVE, RIGHT INTO ITHENDELE DRIVE, LEFT INTO NTUZUMA ACCESS ROAD, INTO INDUSTRIAL PARK ROAD, LEFT INTO PHOENIX HIGHWAY, RIGHT INTO PARTHENON STREET, LEFT AND PROCEED TO PHOENIX TAXI RANK DIRECT AND RETURN ALONG THE SAME ROUTE IN REVERSE.

12.5 FORWARD ROUTE

3. LINDELANI TO PHOENIX TAXI RANK

From Lindelani Taxi Rank on Dukuza Street, along Dukuza Street into Vxamu Drive, right into Ihobhe Drive, right into Ithendele Drive, left into Ntuzuma Access Road, into Industrial Park Road, left into Phoenix Highway, right into Parthenon Street, left and proceed to Phoenix Taxi Rank direct and return along the same route in reverse.

12.6 FORWARD ROUTE

5. LINDELANI TO UMHLANGA

5.1. From Lindelani Taxi Rank, along the routes described in above, into Newlands Express Way, left into Mpangele Road, along Mpangele Road, left into Malandela Road, along Malandela Road, right into the on-ramp to KwaMashu Highway (M25), along M25 into R102, left into Rinaldo Road, left into Umhlanga Rocks Drive, along Umhlanga Rocks Drive (M12), into Lighthouse Road, left into Tanager Way and proceed to an approved Taxi Rank on Tanager Way direct and return along the same route in reverse.

ALTERNATE 2

5.2. KwaMashu Highway (M25), left into the on-ramp to the National Route (N2), along the N2, left into the off-ramp to M41, right into M41, along M41, left into Umhlanga Rocks Drive off-ramp, turn left into Umhlanga Rocks Drive, along Umhlanga Rocks Drive, turn right into Lighthouse Road, left into Tanager Way and proceed to the approved Taxi Rank on Tanager Way direct and return along the same route in reverse.



LGKZNG06-2017-MAY

REGION: ALL

Application Number: APP0088574

Applicant: B MADLALA ID NO. 5209090377088

Association: LINDELANI TAXI ASSOCIATION

Gazette Number: LGKZNG06-2017-MAY 2)

4) **Applicant Address:** 12 ST TROPEZ SOUTH BEACH DURBAN KWAZULU NATAL

4000

Existing Licence Holder: MR MADLALA

ID NO. 4909235339080

Existing Licence Holder Address:

A 2266 LINDELANI **KWAMASHU** DURBAN KWA-ZULU NATAL 4060

Type of application: DECEASED TRANSFER AND NEW 8) **OPERATING LICENCE**

Operating Licence Number:

LGKZN1403000066

1 X 15 (SEATED) + 0 (STANDING) Vehicle Type: MINIBUS

11) Region: GREATER NORTH

10)

12.1 FROM AN INFORMAL RANK (KWANDLANZI) ON NEW ROAD, ALONG NEW ROAD, LEFT INTO VXAMU AVENUE, OR, (RIGHT INTO DUKUZA STREÉT, LEFT INTO STREET NO 106604), RIGHT INTO STREET NO.106487, ALONG STREET NO.106487, TURN RIGHT INTO STREET NO.106585, INTO STREET NO.106583, RIGHT INTO INGCEBO DRIVE, LEFT INTO NEWLANDS EXPRESS WAY, RIGHT INTO KHANGELA STREET, ALONG KHANGELA STREET, RIGHT INTO NEWLANDS EXPRESS WAY, LEFT INTO CASTLEHILL DRIVE, LEFT INTO HILLDALE DRIVE, RIGHT INTO BRIARDALE DRIVE, RIGHT INTO INANDA ROAD (M21).FROM AN INFORMAL RANK (KWANDLANZI) LINDELANI ON NEW ROAD, ALONG NEW ROAD, LEFT INTO NEWLANDS EXPRESS WAY, TURN RIGHT INTO AN UNNAMED ROAD TO THE QUARRY, ALONG THIS ROAD PASSING THE ROAD TO EMOLWENI CEMETERY, CONTINUE UNTIL THE QUARRY AND RETURN ALONG THE SAME ROUTE TO NEWLANDS EXPRESS WAY. TURN RIGHT INTO NEWLANDS EXPRESS WAY, TURN RIGHT INTO DUKUZA ROAD, TURN RIGHT INTO NEWLANDS EXPRESS WAY, LEFT INTO KHANGELA STREET, ALONG KHANGELA STREET, RIGHT INTO NEWLANDS EXPRESS WAY, LEFT INTO CASTLEHILL DRIVE, LEFT INTO HILLDALE DRIVE, RIGHT INTO BRIADALE DRIVE, RIGHT INTO INANDA ROAD (M21).1.3 FORWARD ROUTE FROM INFORMAL TAXI RANK ON DUKUZA STREET LINDELANI NEAR NEWLANDS EXPRESS WAY (DIRT ROAD), ALONG DUKUZA STREET, INTO VXAMU AVENUE, RIGHT INTO STREET NO 106487, ALONG STREET NO 106487, TURN RIGHT INTO STREET NO 106585, INTO STREET NO 106583, RIGHT INTO INGCEBO DRIVE, LEFT INTO NEWLANDS EXPRESS WAY, RIGHT INTO KHANGELA STREET, ALONG KHANGELA STREET, RIGHT INTO NEWLANDS EXPRESS WAY LEFT INTO CASTLEHILL DRIVE, LEFT INTO HILLDALE DRIVE, RIGHT INTO BRIADALE DRIVE, RIGHT INTO INANDA ROAD (21).

NB ALL THE ROUTES BELOW ORIGINATE FROM THE ABOVE STARTING POINTS.

ALTERNATE ROUTE:

FORWARD ROUTE

INANDA ROAD (M21), INTO INANDA HIGHWAY, BACK INTO INANDA ROAD (M21), INTO SEA COWA LAKE ROAD, RIGHT INTO NORTH COAST ROAD, INTO UMGENI ROAD (R102), INTO SOLDIERS WAY TAXI RANK, OR FIELD STREET, LEFT INTO LEOPOLD STREET, RIGHT INTO WARWICK AVENUE, LEFT INTO ETNA LANE PROCEEDING TO WARWICK AVENUE/CANONGATE ROAD TAXI RANK. FORWARD ROUTE

INANDA ROAD (M21), INTO INANDA HIGHWAY, BACK INTO INANDA ROAD (M21), RIGHT INTO AN ON RAMP TO THE N2, LÉFT INTO NEW UMGENI ROAD (M19), ALONG M19, RIGHT INTO ALPINE ROAD (M10), INTO BRICKFIELD ROAD, RIGHT INTO RANDLES ROAD, LEFT INTO AN ON RAMP TO THE N3, EASTBOUND, ALONG THE N3, INTO COMMERCIAL RAO, LEFT INTO FIELD STREET, AND PROCEED TO SOLDIERS WAY TAXI RANK, OR ALONG FIELD STREET, LEFT INTO LEOPO.

12.2 FROM LINDELANI TAXI RANK, ALONG THE ROUTES DESCRIBED IN ABOVE, INTO NEWLANDS EXPRESS WAY, LEFT INTO MPANGELE ROAD, ALONG MPANGELE ROAD, LEFT INTO MALANDELA ROAD, ALONG MALANDELA ROAD, RIGHT INTO THE ON-RAMP TO KWAMASHU HIGHWAY (M25), ALONG M25 INTO R102, LEFT INTO RINALDO ROAD, LEFT INTO UMHLANGA ROCKS DRIVE, ALONG UMHLANGA ROCKS DRIVE (M12), INTO LIGHTHOUSE ROAD, LEFT INTO TANAGER WAY AND PROCEED TO AN APPROVED TAXI RANK ON TANAGER WAY DIRECT AND RETURN ALONG THE SAME ROUTE IN REVERSE ALTERNATE

KWAMASHU HIGHWAY (M25), LEFT INTO THE ON-RAMP TO THE NATIONAL ROUTE (N2), ALONG THE N2, LEFT INTO THE OFF-RAMP TO M41, RIGHT INTO M41, ALONG M41, LEFT INTO UMHLANGA ROCKS DRIVE OFF-RAMP, TURN LEFT INTO UMHLANGA ROCKS DRIVE, ALONG UMHLANGA ROCKS DRIVE, TURN RIGHT INTO LIGHTHOUSE ROAD, LEFT INTO TANAGER WAY AND PROCEED TO THE APPROVED TAXI RANK ON TANAGER WAY DIRECT AND RETURN ALONG THE SAME ROUTE IN REVERSE.



LGKZNG06-2017-MAY

REGION: ALL

12.3 LINDELANI TO DURBAN.

1.1 FROM AN INFORMAL RANK (KWANDLANZI), LINDELANI ON NEW ROAD, ALONG NEW ROAD, LEFT INTO VXAMU AVENUE, OR, (RIGHT INTO DUKUZA STREET, LEFT INTO STREET NO.106604), RIGHT INTO STREET NO.106487, ALONG STREET NO.106487, TURN RIGHT INTO STREET NO.106585, INTO STREET NO.106583, RIGHT INTO INGCEBO DRIVE, LEFT INTO NEWLANDS EXPRESS WAY, RIGHT INTO KHANGELA STREET, ALONG KHANGELA STREET, RIGHT INTO NEWLANDS EXPRESS WAY, LEFT INTO CASTLEHILL DRIVE, LEFT INTO HILLDALE DRIVE, RIGHT INTO BRIARDALE DRIVE, RIGHT INTO INANDA IROAD (M21).

1.2 FROM AN INFORMAL RANK (KWANDLANZI), LINDELANI ON NEW ROAD, ALONG NEW ROAD, LEFT INTO NEWLANDS EXPRESS WAY, TURN RIGHT INTO AN UNNAMED ROAD TO THE QUARRY, ALONG THIS ROAD PASSING THE ROAD TO EMOLWENI CEMETRY, CONTINUE UNTIL THE QUARRY AND RETURN ALONG THE SAME ROUTE TO NEWLANDS EXPRESS WAY, TURN RIGHT INTO NEWLANDS EXPRESS WAY, TURN RIGHT INTO DUKUZA ROAD, TURN RIGHT INTO NEWLANDS EXPRESS WAY, LEFT INTO KHANGELA STREET, ALONG KHANGELA STREET, RIGHT INTO NEWLANDS EXPRESS WAY, LEFT INTO CASTLEHILL DRIVE, LEFT INTO HILLDALE DRIVE, RIGHT INTO BRIARDALE DRIVE, RIGHT INTO INANDA ROAD (M21).

1.3 FROM AN INFORMAL TAXI RANK ON DUKUZA STREET LINDELANI NEAR NEWLANDS EXPRESS WAY (DIRT ROAD), ALONG DUKUZA STREET, INTO VXAMU AVENUE, RIGHT INTO STREET NO.106487. ALONG STREET NO.106487, TURN RIGHT INTO STREET NO.106585, INTO STREET NO.106583, RIGHT INTO INGCEBO DRIVE, LEFT INTO NEWLANDS EXPRESS WAY, RIGHT INTO KHANGELA STREET, ALONG KHANGELA STREET, RIGHT INTO NEWLANDS EXPRESS WAY, LEFT INTO CASTLEHILL DRIVE, LEFT INTO HILLDALE DRIVE, RIGHT INTO BRIARDALE DRIVE, RIGHT INTO INANDA ROAD (M21).

N.B. ALL THE ROUTES BELOW ORIGINATE FROM THE ABOVE STARTING POINTS.

ALTERNATE ROUTE: 1.4 FORWARD ROUTE INANDA ROAD (M21), INTO INANDA HIGHWAY, BACK INTO INANDA ROAD (M21), INTO SEA COW LAKE ROAD, RIGHT INTO NORTH COAST ROAD, INTO UMGENI ROAD (R102), INTO SOLDIERS WAY, RIGHT INTO PINE STREET INTO FIELD STREET AND PROCEED TO SOLDIERS WAY TAXI RANK, OR FIELD STREET, LEFT INTO LEOPOLD STREET, RIGHT INTO WARWICK AVENUE, LEFT INTO ETNA LANE PROCEEDING TO WARWICK AVENUE/CANONGATE ROAD TAXI RANK.

1.5 FROM INANDA ROAD (M21), INTO INANDA HIGHWAY, BACK INTO INANDA ROAD (M21), RIGHT INTO AN ON-RAMP TO THE N2, LEFT INTO NEW UMGENI ROAD (M19), ALONG M19, RIGHT INTO ALPINE ROAD (M10), INTO BRICKFIELD ROAD, RIGHT INTO RANDLES ROAD, LEFT INTO AN ON-RAMP.

12.4 LINDELANI TO POINT

FROM INANDA ROAD (M21), INTO INANDA HIGHWAY, BACK INTO INANDA ROAD (M21), INTO SEA COW LAKE ROAD, RIGHT ITNO NORTH COAST ROAD, INTO UMGENI ROAD, LEFT INTO ARGYLE ROAD, RIGHT INTO BRICKHILL ROAD, INTO POINT ROAD, RIGHT INTO BAY TERRACE, RIGHT INTO STANGER STREET, LEFT INTO ORDINANCE ROAD, LEFT INTO SOLDIERS WAY, RIGHT INTO QUEEN STREET, RIGHT INTO FIELD STREET, AND PROCEED TO SOLDIERS WAY TAXI RANK, OR, LEFT INTO LEOPOLD STREET, RIGHT INTO WARWICK AVENUE, LEFT INTO ETNA LANE AND PROCEED TO WARWICK AVENUE/CANONGATE TAXI RANK.

12.5 LINDELANI TO UMHLANGA

ALONG THE ROUTES DESCRIBED IN (A, B OR C) ABOVE, INTO NEWLANDE EXPRESS WAY, LEFT INTO MPANGELE ROAD, ALONG MPANGELE ROAD, LEFT INTO MALANDELA ROAD, ALONG MALANDELA ROAD, RIGHT INTO THE ON-RAMP TO KWAMASHU HIGHWAY (M25), ALONG M25 INTO R102, LEFT INTO RINALDO ROAD, LEFT INTO UMHLANGA ROCKS DRIVE (M12), INTO LIGHTHOUSE ROAD TO AN APPROVED TAXI RANK ON TANAGER WAY.

ALTERNATIVE ROUTE.

FROM KWAMASHU HIGHWAY (M25), LEFT INTO THE ON-RAMP TO THE NATIONAL ROUTE (N2), ALONG THE N2, LEFT INTO THE OFF-RAMP TO M41, RIGHT ITNO M41, ALONG M41, LEFT INTO UMHLANGA ROCKS DRIVE OFF-RAMP, TURN LEFT INTO UMHLANGA ROCKS DRIVE, ALONG UMHLANGA ROCKS DRIVE, TURN RIGHT INTO LIGHTHOUSE ROAD, LEFT INTO TANAGER WAY AND PROCEED TO THE END POINT ON TANAGER WAY DIRECT AND RETURN ALONG THE SAME ROUTE IN REVERSE.



12.6

GAZETTE

LGKZNG06-2017-MAY

REGION: ALL

FORWARD ROUTE 3 INTO DUKUZA STREET, INTO VXAMU DRIVE, RIGHT INTO IHOLBHE DRIVE, RIGHT INTO ITHENDELE DRIVE, LEFT INTO NTUZUMA ACCESS ROAD, INTO INDUSTRIAL PARK ROAD, LEFT ONTO PHOENIX HIGHWAY, RIGHT INTO PARTHENON STREET, LEFT AND PROCEED TO PHOENIX TAXI RANK DIRECT AND RETURN ALONG THE SAME ROUTE IN REVERSE.



LGKZNG06-2017-MAY

REGION: ALL

1) Application Number: APP0088576

 Applicant: MASEYAMA TRADING (PTY) LTD ID NO. 2012/027564/07
 Association: NOT AVAILABLE

5) Existing Licence Holder: NOT APPLICABLE

ID NO. NOT APPLICABLE

7) Type of application: NEW OPERATING LICENCE

9) Vehicle Type: OTHER11) Region: UTHUKELA

2)

4) Applicant Address:

P.O BOX 4191 WASBANK 2920

6) Existing Licence Holder Address:

NOT APPLICABLE

8) Operating Licence Number: NOTAVAILABLE

Gazette Number: LGKZNG06-2017-MAY

10) 1 X 0 (SEATED)

12.1 FROM 1103 EKUVUKENI TOWNSHIP,LADYSMITH TO PRE-ARRANGED PICK UP POINTS WITHIN A RADIUS OF 50 KILOMETRE AND PRE ARRANGED TOURIST ATTRACTION WITHIN THE PROVINCE OF KWAZULUNATAL AND RETURN



LGKZNG06-2017-MAY

REGION: ALL

1) Application Number: APP0088577

Applicant: B MADLALA ID NO. 5209090377088

Association: LINDELANI TAXI ASSOCIATION

5) Existing Licence Holder: MR MADLALA

7) Type of application: DECEASED TRANSFER

ID NO. 4909235339080

2) Gazette Number: LGKZNG06-2017-MAY

4) Applicant Address: 12 ST TROPEZ SOUTH BEACH

DURBAN KWAZULU NATAL

4000

6) Existing Licence Holder Address:

A833 CONGELLA RD KWAMASHU, DURBAN KWA ZULU NATAL KWA-ZULU NATAL

4360

8) Operating Licence Number: LKNKZN0120233

10) 1 X 14 (SEATED) + 0 (STANDING)

11) Region: GREATER NORTH

9) Vehicle Type: NOT AVAILABLE

12.1 FORWARD ROUTE

4. LINDELANI TO KWAMASHU STATION – TOWN CENTRE

From Lindelani Taxi Rank along the routes detailed above within Lindelani area, into Newlands Express Way, left into Mpangele Road, left into Malandela Road and proceed along Malandela Road to KwaMashu Main/Malandela Road Taxi Rank at the Town Centre direct and return along the same Route in reverse.



LGKZNG06-2017-MAY

REGION: ALL

12.2 APPROVED ROUTES LINDELANI TAXI ASSOCIATION

Route 1 LINDELANI TO DURBAN

1.1 FORWARD ROUTE

From an informal Rank (KwaNdlanzi), Lindelani on New Road, along New Road, left into Vxamu Avenue, OR, (right into Dukuza Street, left into Street No.106604), right into Street No.106487, along Street No.106487, turn right into Street No.106585, into Street No.106583, right into Ingcebo Drive, left into Newlands Express Way, right into Khangela Street, along Khangela Street, right into Newlands Express Way, left into Castlehill Drive, left into Hilldale Drive, right into Briardale Drive, right into Inanda Road (M21).

1.2 FORWARD ROUTE

From an informal Rank (KwaNdlanzi), Lindelani on New Road, along New Road, left into Newlands Express Way, turn right into an unnamed Road to the Quarry, along this road passing the Road to Emolweni Cemetry, continue until the Quarry and return along the same route to Newlands Express Way, turn right into Newlands Express Way, turn right into Dukuza Road, turn right into Newlands Express Way, left into Khangela Street, along Khangela Street, right into Newlands Express Way, left into Castlehill Drive, left into Hilldale Drive, right into Briardale Drive, right into Inanda Road (M21).

1.3 FORWARD ROUTE

From an informal Taxi Rank on Dukuza Street Lindelani near Newlands Express Way (dirt road), along Dukuza Street, into Vxamu Avenue, right into Street No.106487. along Street No.106487, turn right into Street No.106585, into Street No.106583, right into Ingcebo Drive, left into Newlands Express Way, right into Khangela Street, along Khangela Street, right into Newlands Express Way, left into Castlehill Drive, left into Hilldale Drive, right into Briardale Drive, right into Inanda Road (M21).

N.B. ALL THE ROUTES BELOW ORIGINATE FROM THE ABOVE STARTING POINTS.

ALTERNATE ROUTE: 1.4 FORWARD ROUTE

Inanda Road (m21), into Inanda Highway, back into Inanda Road (M21), into Sea Cow Lake Road, right into North Coast Road, into Umgeni Road (R102), into Soldiers Way, right into Pine Street into Field Street and proceed to Soldiers Way Taxi Rank, OR Field Street, left into Leopold Street, right into Warwick Avenue, left into Etna Lane proceeding to Warwick Avenue/Canongate Road Taxi Rank.

1.5 FORWARD ROUTE

Inanda Road (M21), into Inanda Highway, back into Inanda Road (M21), right into an on-ramp to the N2, left into New Umgeni Road (M19), along M19, right into Alpine Road (M10), into Brickfield Road, right into Randles Road, left into an on-ramp to the N3, Eastbound, along the N3, into Commercial Road, left into Field Street, and proceed to Soldiers Way Taxi Rank, OR along Field Street, left into Leopold Street, right into Warwick Avenue, left into Etna Lane and proceed to Warwick Avenue/Canongate Road Taxi Rank.

1.6 FORWARD ROUTE

Inanda Road (M21), into Inanda Highway, back into Inanda Road (M21), right into the on-ramp to the N2, along the N2, left into the N3 off-ramp, along the N3, into Commercial Road, left into Field Street and proceed to Soldiers Way, OR along Field Street, left into Leopold Street, right into Warwick Avenue, left into Etna Lane and proceed to Warwick Avenue/Cannongate Road Taxi Rank.



LGKZNG06-2017-MAY

REGION: ALL

12.3 LINDELANI TO POINT

FORWARD ROUTE 2

INANDA ROAD (M21), INTO INANDA HIGHWAY, BACK INTO INANDA ROAD (M21), INTO SEA COW LAKE ROAD, RIGHT ITNO NORTH COAST ROAD, INTO UMGENI ROAD, LEFT INTO ARGYLE ROAD, RIGHT INTO BRICKHILL ROAD, INTO POINT ROAD, RIGHT INTO BAY TERRACE, RIGHT INTO STANGER STREET, LEFT INTO ORDINANCE ROAD, LEFT INTO SOLDIERS WAY, RIGHT INTO QUEEN STREET, RIGHT INTO FIELD STREET, AND PROCEED TO SOLDIERS WAY TAXI RANK, OR, LEFT INTO LEOPOLD STREET, RIGHT INTO WARWICK AVENUE, LEFT INTO ETNA LANE AND PROCEED TO WARWICK AVENUE/CANONGATE TAXI RANK.

12.4 LINDELANI TO PINETOWN

FORWARD ROUTE 3

2 1

INANDA ROAD (M21), INTO INANDA HIGHWAY, BACK INTO INANDA ROAD (M21), RIGHT INTO THE ON-RAMP TO THE N2, RIGHT INTO UMGENI ROAD (M19), ALONG M19,, TURN RIGHT INTO BLAIR ATHOLL ROAD (M32), INTO SHEPSTONE ROAD (M32), OR LEFT INTO CHELSEA AVENUE. LEFT INTO ESCOM ROAD, RIGHT INTO ST. JOHN'S AVENUE, RIGHT INTO OLD MAIN ROAD, LEFT INTO CROMPTON ROAD, RIGHT INTO HILL STREET AND PROCEED TO THE END POINT DIRECT AND RETURN.

ALONG THE ABOVE ROUTES, INTO OLD MAIN ROAD, INTO RICHMOND ROAD, RIGHT INTO ALEXANDER ROAD, LEFT INTO ALBERT STREET, RIGHT INTO MALCOLM ROAD, RIGHT INTO CIRCUIT ROAD, INTO KYALAMI ROAD, RIGHT INTO HILLCLIMB ROAD, LEFT INTO TRAFFORD ROAD, RIGHT INTO ALEXANDER ROAD, TO THE END POINT ON ALEXANDER ROAD DIRECT AND RETURN.

12.5 LINDELANI TO KWAMASHU STATION -TOWN CENTRE

FORWARD ROUTE 4

ALONG THE ROUTES DETAILED ABOVE WITHIN LINDELANI AREA (A, B OR C), INTO NEWLANDS EXPRESS WAY, LEFT INTO MPANGELE ROAD, LEFT INTO MALANDELA ROAD AND PROCEED ALONG MALANDELA ROAD TO KWAMASHU MAIN/MALANDELA ROAD TAXI RANK AT THE TOWN CENTRE DIRECT AND RETURN ALONG THE SAME ROUTE IN REVERSE.



LGKZNG06-2017-MAY

REGION: ALL

12.6 ROUTE 1

LINDELANI TO DURBAN FORWARD ROUTE A

FROM AN INFORMAL RANK (KWANDLANZI) ON NEW ROAD, ALONG NEW ROAD, LEFT INTO VXAMU AVENUE, OR, (RIGHT INTO DUKUZA STREET, LEFT INTO STREET NO.106604), RIGHT INTO STREET NO.106487, ALONG STREET NO.106487, TURN RIGHT INTO STREET NO.106585, INTO STREET NO.106583, RIGHT INTO INGCEBO DRIVE, LEFT INTO NEWLANDS EXPRESS WAY, RIGHT INTO KHANGELA STREET, ALONG KHANGELA STREET, RIGHT INTO NEWLANDS EXPRESS WAY, LEFT INTO CASTLEHILL DRIVE, RIGHT INTO HILLDALE DRIVE, RIGHT INTO BRIARDALE DRIVE, RIGHT INTO INANDA

1 2

ROAD (M21).

From an informal Rank (Kwandlanzi) Lindelani on New Road, along New Road, left into Newlands Express Way, turn right into an unnamed Road to the Quarry, along this road passing the Road to Emolweni Cemetery, continue until the Quarry and return along the same route to Newlands Express Way, turn right into Newlands Express Way, turn right into Dukuza Road, turn right into Newlands Express Way, left into Khangela Street, along Khangela Street, right into Newlands Express Way, left into Castlehill Drive, left into Hilldale Drive, right into Briadale Drive, right into Inanda Road (M21).

1.3 Forward Route From informal Taxi Rank on Dukuza Street Lindelani near Newlands Express Way (dirt road), along Dukuza Street, into Vxamu Avenue, right into Street No 106487, along Street No 106487, turn right into Street No 106585, into Street No 106583, right into Ingcebo Drive, left into Newlands Express Way, right into Khangela Street, along Khangela Street, right into Newlands Express Way, left into Castlehill Drive, left into Hilldale Drive, right into Briadale Drive, right into Inanda Road (21).

NB ALL THE ROUTES BELOW ORIGINATE FROM THE ABOVE STARTING POINTS.

ALTERNATE ROUTE: 1.4. FORWARD ROUTE

Inanda Road (M21), into Inanda Highway, back into Inanda Road (M21), into Sea CowaLake Road, right into North Coast Road, into Umgeni Road (R102), into Soldiers Way TaxiRank, or Field Street, left into Leopold Street, right into Warwick Avenue, left into Etna Lane proceeding to Warwick Avenue/Canongate Road Taxi Rank.

1.5

FORWARD ROUTE

Inanda Road (M21), into Inanda Highway, back into Inanda Road (M21), right into an on ramp to the N2, left into new Umgeni Road (M19), along M19, right into Alpine Road (M10), into Brickfield Road, right into Randles Road, left into an on ramp to the N3, Eastbound, along the N3, into Commercial Rao, left into Field Street, and proceed to Soldiers Way Taxi Rank, or along Field Street, left into Leopold Street, right into Warwick Avenue, left into Etna and proceed to Warwick Avenue/Canongate Road Taxi Rank.

1.6

FORWARD ROUTE

Inanda Road (21), into Inanda Highway, back into Inanda Road (M21), right into the on ramp to the N2, along the N2, left into N3 off-ramp, along the N3, into Commercial Road, left into Field Street and proceed to Soldiers Way, or along Field Street, left into Leopold Street, right into Warwick Avenue, left into Etna Lane and proceed to Warwick Avenue/Canongate Road Taxi Rank.

12.7 LINDELANI TO PHOENIX TAXI RANK

FORWARD ROUTE 3

INTO DUKUZA STREET, INTO VXAMU DRIVE, RIGHT INTO IHOLBHE DRIVE, RIGHT INTO ITHENDELE DRIVE, LEFT INTO NTUZUMA ACCESS ROAD, INTO INDUSTRIAL PARK ROAD, LEFT INTO PHOENIX HIGHWAY, RIGHT INTO PARTHENON STREET, LEFT AND PROCEED TO PHOENIX TAXI RANK DIRECT AND RETURN ALONG THE SAME ROUTE IN REVERSE.

12.8 N.B. ALL THE ROUTES BELOW (ROUTES 1-7) ORIGINATE FROM THE ABOVE ROUTES. A, B OR C.

FORWARD ROUTE 1A

INANDA ROAD (M21), INTO INANDA HIGHWAY, BACK INTO INANDA ROAD (M21) INTO SEA COW LAKE ROAD, RIGHT INTO NORTH COAST ROAD, INTO UMGENI ROAD, INTO SOLDIERS WAY, RIGHT INTO FIELD STREET AND PROCEED TO SOLDIERS WAY TAXI RANK, OR ALONG FIELD STREET, LEFT INTO LEOPOLD STREET, RIGHT INTO WARWICK AVENUE, LEFT INTO ETNA LANE PROCEEDING TO WARWICK AVENUE/CANONGATE ROAD TAXI RANK.



LGKZNG06-2017-MAY

REGION: ALL

12.9 RETURN ROUTE 1B

FROM SOLDIERS WAY TAXI RANK, RIGHT INTO FIELD STREET, INTO ALBERT STREET, INTO UMGENI ROAD (R102), INTO NORTH COAST ROAD, LEFT INTO SEA COW LAKE ROAD, INTO INANDA ROAD (M21), ALONG INANDA ROAD, INTO INANDA HIGHWAY AND CONTINUE AS PER THE RETURN ROUTES IN 1A OR 1C ABOVE.

ALTERNATIVELY

FROM SOLDIERS WAY TAXI RANK, RIGHT INTO FIELD STREET, LEFT INTO LEOPOLD STREET, ALONG LEOPOLD STREET, INTO CANONGATE ROAD, INTO THE N3, WESTBOUND, ALONG THE N3, INTO THE ON-RAMP TO THE N2, ALONG THE N2, LEFT INTO INANDA ROAD OFF-RAMP, LEFT INTO INANDA ROAD (M21), INTO INANDA HIGHWAY AND CONTINUEAS PER ANY OF THE ABOVE ROUTES.

12.10 FORWARD ROUTE

1.7 LINDELANI TO POINT

Inanda Road (M21), into Inanda Highway, back into Inanda Road (M21), into Sea Cow Lake Road, right into North Coast Road, into Umgeni Road(R102), left into Argyle Road, right into Brickhill Road, into Point, into Point Road, right into Bay Terrace, right into Stanger Street, left into Ordnance Road, left into Soldiers Way, right into Queen Street, right into Field Street, and proceed to Soldiers Way Taxi Rank, OR left into Leopold Street, right into Warwick Avenue, left into Etna Lane and proceed to Warwick Avenue/Canongate Road Taxi Rank.

12.11 FORWARD ROUTE

3. LINDELANI TO PHOENIX TAXI RANK

From Lindelani Taxi Rank on Dukuza Street, along Dukuza Street into Vxamu Drive, right into Ihobhe Drive, right into Ithendele Drive, left into Ntuzuma Access Road, into Industrial Park Road, left into Phoenix Highway, right into Parthenon Street, left and proceed to Phoenix Taxi Rank direct and return along the same route in reverse.



LGKZNG06-2017-MAY

REGION: ALL

1) Application Number: APP0088579

Applicant: XA ZAKWE ID NO. 6703085226085

Association: AZALEA TAXI ASSOCIATION

2) Gazette Number: LGKZNG06-2017-MAY

4) Applicant Address: 1036 UNIT 5 AZALEA PIETERMARITZBURG KWA-ZULU NATAL

3201

5) Existing Licence Holder: NOT APPLICABLE

ID NO. NOT APPLICABLE

6) Existing Licence Holder Address:

NOT APPLICABLE

7) Type of application: NEW OPERATING LICENCE

8) Operating Licence Number: NOTAVAILABLE

9) Vehicle Type: MINIBUS

10) 1 X 15 (SEATED) + 0 (STANDING)

11) Region: UMGUNGUNDLOVU

12.1 AZALEA TO PIETERMARITZBURG VIA UNIT 18, FEZOKUHLE SCHOOL, 30, MAQINASE, POST OFFICE. RESTRICTED FROM PICKING UP ON FORWARD LEG BETWEEN 30 AND PIETERMARITZBURG, RESTRICTED FROM SETTING DOWN ON RETURN LEG BETWEEN 30 AND PIETERMARITZBURG.

This gazette is also available free online at www.gpwonline.co.za



LGKZNG06-2017-MAY

REGION: ALL

1) Application Number: APP0088583

 Applicant: NL DLAMINI ID NO. 5505150266081

Association: BERGVILLE TAXI ASSOCIATION

5) Existing Licence Holder: SD DLAMINI

ID NO. 4811165530086

2) Gazette Number: LGKZNG06-2017-MAY

4) Applicant Address: P.O BOX 397 BERGVILLE 3350

6) Existing Licence Holder Address:

PO BOX 233 BERGVILLE KWAZULU-NATAL

3350

Type of application: RENEWAL AND DECEASED

TRANSFER

9) Vehicle Type: MIDIBUS

8) Operating Licence Number:

LGKZN0303000315

10) 1 X 22 (SEATED) + 0 (STANDING)

11) Region: UTHUKELA

- 12.1 FROM BERGVILLE TAXI RANK STRAIGHT WITH HIGH STREET, TURN LEFT TO SHARRAT STREET, TURN LEFT INTO WEST STREET, TURN LEFT INTO P11-1, TURN RIGHT INTO N3, TURN LEFT R103, TURN LEFT INTO SHEPSTONE AVENUE, TURN RIGHT INTO ALBERT STREET, TURN RIGHT INTO ESTCOURT TAXI RANK AND RETURN INTO THE SAME ROUTE.
- 12.2 FROM BERGVILLE TAXI RANK TO POINTS WITHIN THE PROVINCE OF KWAZULU-NATAL ONLY. NO PICKING UP OR SETTING DOWN OF PASSENGERS EN ROUTE
- 12.3 BERGVILLE TO QWAQWA FROM BERGVILLE TAXI RANK, STRAIGHT WITH HIGH STREET, TURN LEFT TO SHARRAT STREET, TURN RIGHT TO TATHAM ROAD, TURN LEFT TO KINGSWAY, TURN RIGHT TO P340, TURN LEFT TO R712, TURN LEFT TO R57, TURN LEFT TO PHUTHADITJABA, TURN LEFT TO MONOR STREET, TURN LEFT TO SINSENG TAXI RANK AND RETURN ON THE SAME ROUTE.
- BERGVILLE TO LADYSMITH
 FROM BERGVILLE STREET TAXI RANK, STRAIGHT WITH HIGH STREET, TURN LEFT INTO SHARRAT
 STREET, TURN RIGHT INTO TATHAM ROAD, TURN RIGHT INTO KINGSWAY, TURN RIGHT INTO P340,
 TURN INTO P30 TURN LEFT INTO P110, TURN RIGHT INTO N11-1, TURN LEFT INTO MURCHISON
 STREET, TURN RIGHT INTO KING STREET, TURN LEFT TO INTO LYLLEL STREET, TURN RIGHT INTO
 LADYSMITH TAXI RANK.
- 12.5 FROM BERGVILLE TAXI RANK STRAIGHT WITH HIGH STREET, TURN LEFT TO SHARRAT STREET, TURN LEFT TO WEST STREET, TURN LEFT TO P11-1, TURN RIGHT TO N3, TURN LEFT TO HOWICK AVENUE, STRAIGHT TO UNIVERSITY PARK TAXI RANK TO DURBAN AND RETURN ON THE SAME ROUTE.
- 12.6 BERGVILLE TO NEWCASTLE FROM NEWCASTLE TAXI RANK STRAIGHT WITH HIGH STREET, TURN RIGHT TO SHARRAT STREET, TURN RIGHT TO SOUTH STREET, TURN LEFT TO KINGSWAY, TURN RIGHT TO P340, TURN RIGHT TO P30, TURN LEFT TO P11-1, TURN RIGHT TO KING STREET, TURN LEFT TO LYLLEL STREET, JOIN CROWSHAW STREET AND JOIN NEWCASTLE ROAD, JOIN N11, STRAIGHT, TURN RIGHT INTO ALLEN STREET, TURN LEFT TO NEWCASTLE TAXI RANK AND RETURN ON THE SAME ROUTE.
- 12.7 FROM ZWELISHA TAXI RANK, STRAIGHT WITH P288, TURN RIGHT TO A32886 TO RESERVE B AND RETURN, JOIN D1378, TURN RIGHT TO D1379 AND JOIN P288, TURN RIGHT TO P340, TURN LEFT TO KINGSWAY, TURN RIGHT TO TATHAM, TURN LEFT TO WEST STREET, LEFT TO BERGVILLE TAXI RANK, DIRECT AND RETURN ON THE SAME ROUTE.
- 12.8 FROM BERGVILLE TAXI RANK, STRAIGHT WITH HIGH STREET, TURN LEFT TO SHARRAT STREET, TURN RIGHT TO TATHAM ROAD, TURN TO KINGSWAY, AND TURN RIGHT TO P340. TURN RIGHT TO R74, TURN RIGHT TO N5, TURN LEFT N3, STRAIGHT JOIN M2, LEFT TO HORROW ROAD, LEFT TO UNDERSON STREET, RIGHT TO VON WELLEIG, TURN LEFT TO JEPPE STREET, RIGHT INTO RESSICK STREET, TURN RIGHT TO DEVILLIERS STREET, STRAIGHT TO PARK CITY TAXI RANK IN JOHANNESBURG AND DIRECT AND RETURN TO THE SAME ROUTE.



LGKZNG06-2017-MAY

REGION: ALL

Application Number: APP0088588

Applicant: NE KHUZWAYO ID NO. 6204175786088

Association: KWAMAKHUTHA UTD TAXI OWNERS

ASSOCIATION

5) Existing Licence Holder: NOT APPLICABLE

ID NO. NOT APPLICABLE

Gazette Number: LGKZNG06-2017-MAY 2)

4) **Applicant Address:** 1032 KWAMAKHUTHA TOWNSHIP AMANZIMTOTI KWAZULU NATAL 4126

Existing Licence Holder Address: 6)

NOT APPLICABLE

Type of application: NEW OPERATING LICENCE

8) Operating Licence Number: LKNKZN0141921

10) 1 X 21 (SEATED) + 0 (STANDING)

9) Vehicle Type: MINIBUS 11) Region: NINGIZMU 1

12.1 APPROVED ROUTES KWAMAKHUTHA UNITED TAXI OWNERS ASSOCIATION

> 1. From Kwamakhutha Taxi Rank Mthambo Road passing Kwamakhutha Waste Water turn right to section 9,10,11 turn left to Kwamakhutha Comprehensive High School passing Sifiso Supermarket to Kwamakhutha to Kwamakhutha Comprehensive High School passing Kwamakhutha Sports Ground proceed to section 19,20,21,22,23 passing Gospel Church turn right using Sompukane Road to Tioxide, Ezimbokodweni passing Kusakusa Primary School, Zuzumqhuele High School, passing Ekuhlengi Hospital, Orient Primary School left into Old Main Road, left into Pardy Road and proceed to the Taxi Rank in Pardy Road, Isipingo, and return along the same route in reverse.

- 122 2. From Wade Road Ezimangweni turn right to Adams Road straight to Woodhouse Supermarket then turn right M35, passing Kwamakhutha Cemetery, Kwambonwa, Tioxide, Ekhlengeni Hospital, Orient Primary School in Lotus Park straight to Isipingo Pardy Road Taxi Rank direct and return.
- 12.3 3. From Kwamakhutha Taxi Rank, Mthambo Road to Kwashabalala using Old Main Road (M35), turn to Amanzimtoti Road turn left to M37 proceed to Moss Kolnick Road turn left to Lavender Gate Drive to Industrial Park Aunde Factory and return along the same route in reverse.
- ROUTE 1.A. FROM KWAMAKHUTHA TO DURBAN VIA ABOURTOWN FROM A REGISTERED TAXI RANK IN KWAMAKHUTHA TURN RIGHT INTO M14N, PASS COASTAL COLLEGE ON THE LEFT, PASS KWAMAKHUTHA CLINICON THE RIGHT, PASS KWASHABALALA ON THE RIGHT, PASS KWAMAKHUTHA SERVICE STATION ON THE LEFT, TURN RIGHT INTO MASON ROADTURN LEFT TO JOIN M37 PASS SOUTHGATE INDUSTRIAL AREA PROCEED TO CROSS THE FREEWAY OVER THE BRIGDE PASS MOSSKOLNIK ON RAMP TURN LEFT TO JOIN KINGSWAY ROAD (PROCEED TO PASS KINGSWAY HOSPITAL) TURN LEFT IN TO OPPENHEIMER ROAD AND PROCEED STRAIGHT IN TO THE TAXI RANK IN ABOURTOWN

FROM ABOURTOWN MALL TURN LEFT INTO ABOUR ROAD, TURN RIGHT INTO DICKENS ROAD, TURN LEFT INTO M4 FREEWAYNORTH BOUND, PROCEED AND TURN LEFT INTO JACOBS OFF RAMP (DROP ONLY) BACK TO FREEWAY, TURN LEFT INTO MOORE ROAD, RIGHT INTO WARWICK AVENUE, RIGHT INTO ALICE STREET, RIGHT INTO GREY STREET, RIGHT INTO SMITH STREET, RIGHT INTO RUSSEL STREET, LEFT INTO ALEXANDRA STREET, AND PROCEED TO THE TAXI RANK IN NO: 108 AND RETURN USING THE SAME ROUTE.

APPROVED



LGKZNG06-2017-MAY

REGION: ALL

	1 TOVITION OF INWALLIA-NATA		REGION: ALL			
1)	Application Number: APP0088590	2)	Gazette Number: LGKZNG06-2017-MAY			
3)	Applicant: MT NDADANE ID NO. 6712060534082 Association: IZINGOLWENI TAXI OWNERS ASSOCIATION	4)	Applicant Address: PO BOX 234 NQABENI KWAZULU-NATAL 4682			
5)	Existing Licence Holder: TW NDADANE ID NO. 5206055587081	6)	Existing Licence Holder Address: P O BOX 10454 OSLO BEACH PORT SHEPSTONE,KZN KWA-ZULU NATAL 4240			
7)	Type of application: DECEASED TRANSFER	8)	Operating Licence Number: LGKZN1003000340			
9)	Vehicle Type: MINIBUS	10)	1 X 15 (SEATED) + 0 (STANDING)			
11)	Region: UGU-OGWINI					
12.1		FROM IZINGOLWENI TAXI RANK TAKE P284 TO EDEN STORE APPROVED TAXI RANK. OFFLOAD, LOAD AND RETURN ALONG THE FORWARD ROUTE IN REVERSE.				
12.2	FROM IZINGOLWENI TAXI RANK TURN TO N2-22 C	FROM IZINGOLWENI TAXI RANK TURN TO N2-22 ORIBI FLATS AND RETURN ALONG THE SAME ROUTE.				
12.3	IZINGOLWENI TO PORT SHEPSTONE TAXI RANK.					
		FROM IZINGOLWENI TAXI RANK TAKE P284, THEN TURN LEFT TO N2-22 STRAIGHT THROUGH TO PORT SHEPSTONE TAXI RANK AND RETURN ALONG THE SAME ROUTE.				
12.4	12.4 IZINGOLWENI TO THONJENI / MAHLABATHINI.					
	FROM IZINGOLWENI TAXI RANK, TURN LEFT TO N2-22, TUR MAHLABATHINI AND RETURN ALONG THE SAME ROUTE.		IRN RIGHT TO D860 TO THONJENI /			
12.5	IZINGOLWENI TO THUNGWA TAXI RANK.					
	FROM IZINGOLWENI TAXI RANK TURN LEFT TO N2-22, TURN RIGHT TO D1084 TO THUNGWA TAXI RANK. OFFLOAD, LOAD AND RETURN ALONG THE FORWARD ROUTE IN REVERSE.					
12.6	FROM APPROVED TAXI RANK IN IZINGOLWENI, INTO P284. PROCEED ALONG P284 INTO APPROVED TAXI RANK BAMBULA TAXI RANK, TURN LEFT TO P732 ROAD TO GCILIMA TAXI RANK, OFFLOAD, LOAD AND RETURN ALONG THE FORWARD ROUTE IN REVERSE.					
12.7		FROM APPROVED TAXI RANK IN IZINGOLWENI TURN RIGHT INTO P284,INTO N2,TURN LEFT INTO P58, TO CHIBINI TAXI RANK. OFF LOAD, LOAD AND RETURN ALONG THE FORWARD ROUTE IN REVERSE.				
12.8		FROM APPROVED TAXI RANK IN IZINGOLWENI, TURN LEFT INTO N2-22, AND TURN LEFT INTO M4. PROCEED ALONG M4 TO DURBAN APPROVED TAXI RANK. OFFLOAD, LOAD AND RETURN ALONG THE FORWARD ROUTE IN REVERSE.				
12.9		FROM IZINGOLWENI TAXI RANK TURN LEFT TO N2-22.PROCEED ALONG N2-22 INTO HARDING TAXI RANK.OFFLOAD, LOAD AND RETURN ALONG THE FORWARD ROUTE IN REVERSE.				
12.1	FROM IZINGOLWENI TAXI RANK TAKE P284 AND TURN LEFT TO P732 AND STRAIGHT TO MARGATE TAXI RANK AND RETURN ALONG THE SAME ROUTE.					



LGKZNG06-2017-MAY

REGION: ALL

1) Application Number: APP0088593

3) Applicant: NZ ZULU ID NO. 7810051065089

Association: VRYHEID TAXI ASSOCIATION

5) Existing Licence Holder: M ZULU

ID NO. 5307185565086

2) Gazette Number: LGKZNG06-2017-MAY

4) Applicant Address: 260 SOUTH STREET VRYHEID 3100

6) Existing Licence Holder Address:

P O BOX 1548 VRYHEID KWAZULU NATAL

3100

7) Type of application: DECEASED TRANSFER

9) Vehicle Type: NOT AVAILABLE

8) Operating Licence Number: LKNKZN017471

10) 1 X 15 (SEATED) + 0 (STANDING)

11) Region: ZULULAND

12.1 Route 15 - JOHANNESBURG ROUTES

From Railway Station, turn right into Stretch Crescent, to Church Street, into R34 and turn right into N11 into Laingsnek Street, left into Joubert Street, then right again into Pienaar Street, in Volkrust, then continue with R23 past Standerton, passing Greylingstad then right to R51 passing Balfour to join N3 passing Heidelberg turn left to M2 West, turn into Rissik Street, into De Villiers, into Wanderers Street, Taxi Rank in Johannesburg.

Return as per forward journey. TARIFFS: AS PER AGREEMENT

12.2 Route 8 - FROM VRYHEID PLAZA TAXI RANK TO NONGOMA

From Vryheid Plaza Taxi Rank into Stretch Crescent Road, turn left into R66, continue with the same Road, turn right into R618, pass Ngome Police Station then turn right into R66, proceed along R66into Nongoma Taxi Rank and return.

Return Journey: Same as Forward Journey.

12.3 Route 7 - VRYHEID PLAZA TAXI RANK TO NEWCASTLE

From Vryheid Taxi Rank into Church Street, into R33 turn right at Blood River, pass utrcht, then turn left into R23 then turn right and joining Allen Street, proceed into Newcastle Taxi Rank and return.

Return Journey: Same as forward journey.

12.4 Route 6 - FROM VRYHEID PLAZA TAXI RANK TO MAHLABATHINI

From Plaza Taxi Rank into Church Street, into R34 continue with the same Road turn left into R66 and continue with R66, then turn right into Mahlabathini then proceed to Mashona Taxi Rank and return.

Return Journey: Same as forward journey.

12.5 Route 5 - FROM VRYHEID PLAZA TO EMPANGENI

From Vryheid Plaza Taxi Rank in Vryheid into Stretch Crescent, turn left into East Street into R34 and continue with the same road, pass Melmoth turn left to Nkwalini, continue the same Road and turn right into Empangeni Taxi Rank and return.

Return Journey: Same as forward journey.

12.6 Route 4 - FROM VRYHEID PLAZA TO DURBAN

From Vryheid Plaza Taxi Rank left into East Street into R34 and continue along R34, pass Melmoth joining R66, pass Eshowe, pass Gingindlovu till join N2 proceed along N2, pass Ballito then Continue along the coast then turn left into Umgeni Road and turn right into Leopard Street then join Berea Road, continue into New Market turn into Old Fort Road then turn left into Umgeni Road again into New Durban Station Taxi Rank and return.

Return Journey: Same as Forward journey

12.7 Route 3 - FROM VRYHEID PLAZA TO PONGOLA

From Vryheid Plaza Taxi Rank into Stretch Crescent, turn left into R69, continue along R69, pass Louwsburg, continue along R69 then turn left in N2 and proceed until reaching Pongola Taxi Rank, and return.

Return Journey: Same as Forward.



LGKZNG06-2017-MAY

REGION: ALL

12.8 Route 2 - FROM VRYHEID PLAZA TO PAULPIETTERSBURG

From Vryheid Plaza Taxi Rank into Stretch Crescent Road, turn left into R69, turn left into P34/4, continue with the same road and turn right into Paulpiettersburg Taxi Rank and return.

From Vryheid Plaza Taxi Rank, into Church Street, turn right into Emmet Street, join R33, continue with the same road and turn right into Paulpiettersburg Taxi Rank and return.

Return Journey: Same as Forward Journey.

12.9 Route 1 - FROM VRYHEID PLAZA TAXI RANK TO DUNDEE

From Vryheid Plaza Taxi Rank, turn right into Church Street, continue along Church Street, join R34 becoming R33, into and along R33, turn right into Dundee Taxi Rank and return.

Return Journey: Same as Forward Journey.

12.10 ROUTE 16 CHARTER SERVICE:

FROM VRYHEID TAXI RANK TO POINTS WITHIN THE PROVINCE OF KWAZULU-NATAL AND RETURN.

12.11 Route 0

CONDITIONS:

- 1. Passengers may be picked up and / or set down only at designated Taxi Rank or Taxi Stop, which shall exclude Bus Stops.
- 2.On the In Bound Trip Durban, no passengers may be picked up en route from leaving Vryheid, until reaching the Durban Station Taxi Rank.
- 3.On the return trip to Vryheid, no passengers may be set down until reaching Vryheid.
- 4.Entry or Ranking on private property is not permitted without written permission of the landlord, a copy of which must be supplied to the board.
- 5. Without having entered into an agreement with other operator on a common route, as contemplated by Section 88 (2)(B) of Act 22 of 2000, the picking up or setting down of passengers on such route is not permitted. A copy of such agreement must be supplied to the Board.
- 6. Rank Permits are required for all Ranks, in particular for: Durban, Johannesburg, Empangeni, Newcastle and Pongola.
- 7. Picking up or setting down of passengers only permitted at Ranks and Authorised Taxi Stops.
- 8. Charter Service to be allocated only to INDEFINITE OPERATING LICENCES.

12.12 ROUTE 18

VRYHEID PLAZA TAXI RANK TO NQUTHU

From Vryheid Taxi Rank into Church Street and join R34, continue with the same Road and turn left at Bloodriver into P54, continue with the same Road and turn left into Nquthu Taxi Rank.

RETURN JOURNEY: SAME AS FORWAR JOURNEY.

From Vryheid Plaza Taxi Rank into Church Street then turn left into East Street and join R34 continue with the same Road and turn right into P463 continue with the same Road into Emondlo and continue pass Mondlo and turn left into P54 continue with the same Road and turn left into Nquthu Taxi Rank.

RETURN JOURNEY SAME AS FORWARD JOURNEY.

12.13 ROUTE 19

VRYHEID PLAZA TAXI RANK TO LADYSMITH

From Vryheid Plaza Taxi Rank into Church Street and join R34 with become R33 continue with same Road pass Dundee join R602 pass Glencoe, continue with the same Road and join N11 and continue with the same Road until reach Ladysmith Taxi Rank.

RETURN JOURNEY:SAME AS FORWARD JOURNEY.

12.14 ROUTE 20

VRYHEID PLAZA RANK TO NKANDLA

From Vryheid Plaza Taxi Rank into Church Street, and join R34, continue with the same Road and turn left into P54 at Bloodriver, continue with the same Road pass Nquthu continue with the same Road and turn right into Fort Luwis, continue with the same Road until Nkandla Taxi Rank.

RETURN JOURNEY: SAME AS FORWARD JOURNEY.



LGKZNG06-2017-MAY

REGION: ALL

12.15 A. ROUTE 21

FROM VRYHEID PLAZA TAXI RANK TO WANDERERS TAXI RANK IN JOHANNESBURG From Vryheid Plaza Taxi Rank into Strect Crescent Road turn left in R69 turn left into P34/4 continue with Paulpietersburg proceed with R33 and turn left into N2 continue with N2 into Piet Retief continue with N2 into Ermelo, continue with N2 pass Bethal and join N17, continue and pass Leandra, proceed with N17, pass Springs pass Toll Gate and join N3 proceed with N3 join M2 West turn into Rissik Street, into De Villiers into Wanderers Street Taxi Rank in Johannesburg return journey same as forward journey.



LGKZNG06-2017-MAY

REGION: ALL

Application Number: APP0088598

Applicant: NZ ZULU ID NO. 7810051065089

Association: VRYHEID TAXI ASSOCIATION

Existing Licence Holder: M ZULU

ID NO. 5307185565086

Gazette Number: LGKZNG06-2017-MAY 2)

4) **Applicant Address:** 260 SOUTH STREET VRYHEID 3100

Existing Licence Holder Address:

P O BOX 1548 VRYHEID KWAZULU NATAL

7) Type of application: DECEASED TRANSFER

9) Vehicle Type: NOT AVAILABLE

Operating Licence Number: LKNKZN017470

1 X 15 (SEATED) + 0 (STANDING) 10)

11) Region: ZULULAND

Route 13 - FROM BHEKUZULU TAXI RANK TO VRYHEID PLAZA

From Bhekuzulu Taxi Rank into R69, turn right into Stretch Crescent , continue with the same Road and join Church Street, continue with same Road and turn left into West Street, continue with the same Road and turn left into South Street, continue with the same Road and turn right into Stretch Crescent and turn left into Bhekuzulu Taxi Rank.

12.2 Route 0

CONDITIONS:

1. Passengers may be picked up and / or set down only at designated Taxi Rank or Taxi Stop, which shall exclude Bus Stops.

2.On the In Bound Trip Durban, no passengers may be picked up en route from leaving Vryheid, until reaching the Durban Station Taxi Rank.

3.On the return trip to Vryheid, no passengers may be set down until reaching Vryheid.

4. Entry or Ranking on private property is not permitted without written permission of the landlord, a copy of which must be supplied to the board.

5. Without having entered into an agreement with other operator on a common route, as contemplated by Section 88 (2)(B) of Act 22 of 2000, the picking up or setting down of passengers on such route is not permitted. A copy of such agreement must be supplied to the Board.

6. Rank Permits are required for all Ranks, in particular for: Durban, Johannesburg, Empangeni, Newcastle and

7.Picking up or setting down of passengers only permitted at Ranks and Authorised Taxi Stops. 8. Charter Service to be allocated only to INDEFINITE OPERATING LICENCES.

4)



GAZETTE

LGKZNG06-2017-MAY

REGION: ALL

1) Application Number: APP0088599

3) Applicant: NB MASEKO ID NO. 5901060538083 Association: NOT AVAILABLE

2) Gazette Number: LGKZNG06-2017-MAY

Applicant Address: P.O BOX 60513 NEWCASTLE 2940

5) Existing Licence Holder: NOT APPLICABLE

ID NO. NOT APPLICABLE

6) Existing Licence Holder Address:

NOT APPLICABLE

7) Type of application: NEW OPERATING LICENCE

8) Operating Licence Number: NOTAVAILABLE

9) Vehicle Type: MINIBUS

10) 1 X 15 (SEATED) + 0 (STANDING)

11) Region: AMAJUBA

12.1 DEPART FROM UFUDU STREET HOUSE NO.1036N TURN LEFT DRIVE STRAIGHT TOWARDS T-JUNCTION. TURN LEFT INTO MBODLA STREET TOWARDS THE BEND THAT TURNS LEFT, PROCEED WITH MBODLA STREET TO HOUSE NO 982 AND PICK UP KIDS FROM THERE I TURN BACK PROCEED WITH MBODLA STREET THEN TURN RIGHT INTO FEZEKA STREET TO HOUSE NO 1072 TO PICK UP AND TURN LEFT TOWARDS T-JUNCTION AND TURN RIGHT INTO NDLOVU STREET HOUSE NO 885 I PICK UP THEN TURN RIGHT INTO NSWEMPE STREET AND PICK UP IN HOUSE NO 1247 I PROCEED WITH THE SAME STREET TO HOUSE NO 1258 TO PICK UP. TURN RIGHT INTO SANQU STREET AND PICK UP AT HOUSE NO 99, PROCEED WITH SANQU STREET TO HOUSE NO 146 TO PICK UP THEN TURN RIGHT INTO ENJESUTHI STREET AND PICK UP THE LAST AT HOUSE NO 04.

WHEN I'M DONE I TURN RIGHT AND JOIN ASIPHEPHE ROAD AND PROCEED UNTIL THE ROBOT THEN TURN RIGHT INTO ASIPHEPHE ROAD DRIVE STRAIGHT AND TURN LEFT INTO AMAJUBA ROAD AND GO STRAIGHT AND TURN RIGHT TO HLABANI SCHOOL AND DROP THEN TURN LEFT INTO MDLALOSE ROAD TOWARDS T-JUNCTION AND TURN LEFT INTO NKOSIBHAMBATHA ROAD AND GO STRAIGHT AND TURN RIGHT, PROCEED AND TURN LEFT TOWARDS T-JUNCTION AND TURN LEFT TO KHASELIHLE SCHOOL AND DROP THEN PROCEED TO SPHENI AND DROP PROCEED UNTIL STOP SIGN AND TURN RIGHT TOWARDS T-JUNCTION AND RIGHT INTO VUMELANI STREET PROCEED AND TURN LEFT INTO VUMELANI SCHOOL AND DROP.

AFTERNOON START PICK UP AT VUMELANI, FOLLOWED BY SPHENI FOLLOWED BY KHASELIHLE END WITH HLABANI, WHEN THEY ARE ALL INSIDE TAXI THEN DRIVE THEM BACK TO THEIR HOMES AT KWAMATHUKUZA.



LGKZNG06-2017-MAY REGION: ALL

1) Application Number: APP0088600

Applicant: WC ZULU ID NO. 8509091418089

Association: KWANDENGEZI TAXI OWNERS

ASSOCIATION

5) Existing Licence Holder: MP NDLOVU

ID NO. 5304305307085

2) Gazette Number: LGKZNG06-2017-MAY

4) Applicant Address:

A89,90 MAKHATHINI ROAD

KWANDENGEZI

KWAZULU NATAL

3607

6) Existing Licence Holder Address:

P.O BOX 1435 NEW GERMANY KWAZULU-NATAL

3604

7) Type of application: NORMAL TRANSFER 8) Operating Licence Number: LGKZN1503001044

) Vehicle Type: MINIBUS 10) 1 X 10 (SEATED) + 0 (STANDING)

11) Region: DURBAN WEST

12.1 FROM KWANDENGEZI TAXI RANK IN TOM-TOM ROAD, RIGHT INTO AND ALONG OLD RICHMOND ROAD (MR518 WHICH BECOMES MR468), TURN LEFT INTO THE M1, PROCEED INTO AND ALONG RICHMOND ROAD, INTO WESTMEAD AND BACK INTO RICHMOND ROAD, INTO AND ALONG OLD MAIN ROAD, TURN RIGHT INTO ANDERSON STREET TAXI RANK IN PINETOWN, AND RETURN TO KWANDENGEZI TAXI RANK AND RETURN USING THE SAME ROUTE.

KWANDENGEZI TO NEW GERMANY AND RETURN: FROM KWANDENGEZI TAXI RANK IN TOM-TOM ROAD, RIGHT INTO AND ALONG OLD RICHMOND ROAD, TURN LEFT INTO THE M1, PROCEED INTO AND ALONG RICHMOND ROAD, INTO AND ALONG OLD MAIN ROAD, INTO CROMPTON STREET, INTO SHEPSTONE ROAD (M32), INTO ESTON ROAD AND PROCEED TO ANDERSON STREET TAXI RANK ALONG CROMPTON STREET, LAUTH ROAD, GLENUGIE ROAD, OLD MAIN ROAD INTO ANDERSON STREET AND RETURN TO KWANDENGEZI TAXI RANK USING THE SAME ROUTE.

12.2 FROM KWANDENGEZI TAXI RANK IN TOM-TOM ROAD, RIGHT INTO AND ALONG OLD MAIN ROAD, INTO THE M1 WHICH BEBOMCES HIGGINSON HIGHWAY IN AN EASTERLY DIRECTION AND PROCEED INTO GRIMSBY ROAD, INTO SOUTH COAST ROAD, INTO M7, INTO UMBILO ROAD, INTO WARWICK AVENUE, INTO ALICE STREET, LEFT INTO LEOPOLD STREET AND PROCEED TO CANNONGATE TAXI RANK, AND RETURN TO KWANDE-NGEZI TAXI RANK GENERALLY ALONG THE SAME ROOUTE IN THE OPPOSITE DIRECTION.

2.2 FROM KWANDENGEZI TAXI RANK IN TOM-TOM ROAD, RIGHT INTO AND ALONG OLD RICHMOND ROAD (MR518 WHICH BECOMES MR468), TURN LEFT INTO M1, PROCEED INTO AND ALONG RICHMOND ROAD TO THE ON-RAMP TO THE N3, TURN RIGHT ONTO THE N3 AND PROCEED ALONG THE WESTERN FREEWAY (EAST) INTO OLD DUTCH ROAD, INTO ALICE STREET, INTO SOLDIERS' WAY, RIGHT INTO QUEEN STREET, INTO PINE STREET, INTO RUSSEL STREET, LEFT INTO LEOPOLD STREET AND PROCEED TO CANNONGATE TAXI RANK, AND RETURN TO KWANDE-NGEZI TAXI RANK GENERALLY ALONG THE SAME ROUTE IN THE OPPOSITE DIRECTION.



LGKZNG06-2017-MAY

REGION: ALL

1) Application Number: APP0088603

3) Applicant: SJ DLAMINI ID NO. 7510175295089

Association: DAMBUZA TAXI ASSOCIATION

2) Gazette Number: LGKZNG06-2017-MAY

4) Applicant Address:
P.O. BOX 71091
PLESSISLAER
PIETEMARITZBURG
KWA-ZULU NATAL

6) Existing Licence Holder Address:

NOT APPLICABLE

5) Existing Licence Holder: NOT APPLICABLE

ID NO. NOT APPLICABLE

Type of application: NEW OPERATING LICENCE 8) Operating Licence Number: NOTAVAILABLE

9) Vehicle Type: MINIBUS 10) 1 X 15 (SEATED) + 0 (STANDING)

11) Region: UMGUNGUNDLOVU

12.1 DAMBUZA.

INBOUND: FROM DAMBUZA – JOBE BUTCHERY (KPE0016) TO PROFESSOR NYEMBEZI (SYMONS CENTRE) TAXI TERMINAL (KPC0093).

ROUTE: DAMBUZA, MACHIBINI, MR7, MOSES MABHIDA (EDENDALE), LANGALIBALELE (LONGMARKET),

BOSHOFF.

OUTBOUND: FROM PROFESSOR NYMBEZI (SYMONS CENTRE) TAXI TERMINAL (KPC0093) TO DAMBUZA – JOBE BUTCHERY (KPE0016).

ROUTE: PIETERMARITZBURG, PINE, MOSES MABHIDA (EDENDALE), MR7, MACHIBISA, DAMBUZA.

ALTERNATE ROUTINGS.

INBOUND: DAMBUZA, MACHIBINI, MR7, MOSES MABHIDA (EDENDALE), LANGALIBALELE (LONGAMARKET), RETIEF, CHURCH.

B. DAMBUZA, MACHIBISA, MR7, MOSES MABHIDA (EDENDALE), LANGALIBALELE (LONGMARKET). C. PIETERMARITZ, GARFIELD, CHURCH DAMBUZA, MACHIBISA, MR7, MOSES MABHIDA, (EDENDALE), LANGALIBALELE(LONGMARKET), PIETERMARITZ, SYMONS, CHURCH, BOSHOFF.

OUTBOUND: PIETERMARITZ, WEST STREET BUS/TAXI STATION, WEST JABU NDLOVU (LOOP), MOSES MABHIDA (EDENDALE), MR7, MACHIBISA, DAMBUZA.

B. PIETERMARITZ, WEŚT STREET BUS/TÁXI STATION, WEST, BURGER, MOSESE MABHIDA (EDENDALE), MR7, MACHIBISA, DAMBUZA.

C. PIETERMARITZ, WEST STREET BUS/TAXI STATION, WEST, PRINCE ALFRED, CAMPSDRIFT, MOSES MABHIDA (EDENDALE), MR7, MACHIBISA, DAMBUZA

RESTRICTIONS

THE OFF- LOADING OF PASSENGERS ALONG MR7 ONLY PERMITTED BETWEEN THE CALUZA ROAD AND MACHIBISA ROAD INTERSECTION (INBOUND ROUTE AND OUTBOUND ROUTE). ON THIS SECTION OF THE ROUTE THE LOADING OF PASSENGERS IS NOT PERMITTED.



LGKZNG06-2017-MAY

REGION: ALL

12.2 2. MACHIBISA.

INBOUND: FROM DAMBUZA JOE BUTCHERY (KPE0016) TO PROFESSOR NYEMBEZI (SYMONS CENTRE) TAXI TERMINAL (KPC0093).

ROUTE: DAMBUŽA, MACHÍBISA, NANTSHI, UNNMAED ROAD, HH6,HH5, V771, MACHIBISA, HADEBE, LEFT MOUNT PATRIDGE, RIGHT PATA, MACHABISA, MR7, MOSES MABHIDA (EDENDALE), LANGALIBALELE (LONGMARKET), BOSHOFF.

OUTBOUND.

FROM PROFESSOR NYEMBEZI (SYMONS CENTRE) TAXI TERMINAL (KPC0093) TO DAMBUZA-JOBE BUTCHEY (KPE0016).

ROUTE: PITERMARITZ, PINE, MOSES, MABHIDA, (EDENDALE) MR7, MACHIBISA, NANTSHI, UNNAMED ROAD, HH6, HH5, V771, MACHUBISA, HADEBE, LEFT MOUNT PATRIDGE, RIGHT PATA, MACHIBISA, DAMBUZA

ALTERNATE ROUTINGS

INBOUND

A. DAMBUZA, MACHIBISA, NANTSHI, UNNMAED ROAD, HH6, HH5, V771, MACHIBISA. HADEBE, LEFT MOUNT PATRIDGE, RIGHT PATA, MACHIBISA, MR7, MOSES MABHIDA (EDENDALE), (LONGMARKET), RIETIEF, CHURCH.

B. DAMBUZA, MACHIBISA, NANTSHI, UNNMAED ROAD, HH6, HH5, V771, MACHIBISA, HADEBE, LEFT MOUNT PATRIDGE, RIGHT PATA, MACHIBISA, MR7, MOSES MABHIDA (EDENDALE), LANGALIBALELE (LONGAMARKET), RETIEF, PIETERMARITZ, SYMONS, CHURCH, BOSHOFF.

C. DAMBUZA, MACHIBISA, NATSHI, UNNAMED ROAD PATRIDGE, RIGHT PATA, MACHIBISA, MR7, MOSES MABHIDA (EDENDALE), LANGALIBALELE (LONGMARKET), RETIEF, PIETERMARITZ, STMONS, CHURCH, BOSHOFF

OUTBOUND.

A. PIETERMARITZ, WEST STREET BUS /TAXI STATION, WEST, JABU NDLOVU (LOOP), MOSES MABHIDA (EDENDALE), MR7, MACHIBISA, NANSTHI, UNNAMED ROAD, HH6, HH5, V771, MACHIBISA, HADEBE, LEFT MOUNT PATRIDGE, RIGHT PATA, MACHIBISA, DAMBUZA.

B. PIETERMARITZ, WEST STREET BUS/TAXI STATION, WET,BURGER, MOSES MABHIDA (EDENDALE), MR7, MACHIBISA, NANTSHI, UNNAMED ROAD, HH6, HH5, V771, MACHIBISA, HADEBE, LEFT MOUNT PATRIDGE, RIGHT PATA, MACHIBISA, DAMBUZA.

C. PIETERMARITZ, WEST STREET BUS/TAXI STATION, WET, PRINCE ALFRED, CAMPSDRIFT, MOSES MABHIDA (EDENDALE), MR7, MACHIBISA, NANTSHI, UNNAMED ROAD, HH6, HH5, V771, MACHIBISA, HADEBE, LEFT MOUNT PATRIDGE, RIGHT PATA, MACHIBISA, DAMBUZA.

RESCRICTIONS

THE OFF-LOADING OF PASSENGERS ALONG MR7 ONLY PERMITTED BETWEEN THE CALUZA ROAD AND MACHIBISA ROAD INTERSECTIONS (INBOUND ROUTE AND OUTBOUND ROUTE). ON THIS SECTION OF THE ROUTE THE LOADING OF PASSENGERS IS NOT PERMITTED.



LGKZNG06-2017-MAY

REGION: ALL

12.3 NTABENI

INBOUND FROM:DAMBUZA-JOBE BUTCHERY KPE001 TO PROFESSOR NYEMBEZI (SYMONS CENTRE) TAXI TERMINAL (KPC0093).

ROUTE: DAMBUŻA, UNNAMED ROAD, H1, HH2, MACHIBISA, MR7, MOSES MABHIDA (EDENDALE), LANGALIBALELE

(LONGAMARKET), BOSHOFF.

OUTBOUND FROM:PITERMARTZ, PINE, MOSES MABHIDA (EDENDALE), MR7, MACHIBISA, HH2 H1, UNNAMED ROAD, DAMBUZA.

ALTERNATE ROUTING

INBOUND:

A. DAMBUZA, UNNAMED ROAD, H1, HH2, MACHIBISA, MR7, MOSES MABHIDA (EDENDALE), LANGALIBALELE (LONGMARKET), RETIEF, CHURCH.

B. DAMBUZA, UNNAMED ROAD, H1, HH2, MACHIBISA, MR7, MOSES MABHIDA (EDENDALE), LANGALIBALELE (LONGMARKET), RETIEF, PIETERMARITZ, BOURKE, CHURCH.

C. DAMBUZA, UNNAMED ROAD, H1, HH2, MACHIBISA, MR7, MOSES MABHIDA (EDENDALE), LANGALIBALELE (LONGMARKET), RETIEF, CHURCH, PIETERMARTZ, SYMONS, CHURCH, BOSHOFF.

OUTROUND!

A. PIETERMARITZ, WEST STREET BUS/TAXI STATION, WEST, JABU NDLOVU (LOOP), MOSES MABHIDA (EDENDALE), MR7, MACHIBISA, HH2, H1, UNNAMED ROAD, DAMBUZA.

B. PIETERMARITZ, WEST STREET BUS/TAXI STATION, WEST, BURGER, MOSES MABHIDA (EDENDALE), MR7, MACHIBISA, HH2, H1, UNNAMED ROAD, DAMBUZA.

C. PIETERMARTZ, WET STREET BUS/TAXI STATION, WEST, PRINCE ALFRED, CAMPSDRIFT, MOSES MABHIDA (EDENDALE), MR7, MACHIBISA, HH2, H1, UNNAMED ROAD, DAMBUZA.

RESTRICTIONS

THE OFF-LOADING OF PASSENGERS ALONG MR7 ONLY PERMITTED BETWEEN THE CALUZA ROAD AND MACHIBISA ROAD INTERSECTIONS (INBOUNDING ROUTE AND OUTBOUND ROUTE). ON THIS SECTION OF THE ROUTE THE LOADING OF PASSENGERS IS NOT PERMITTED.



LGKZNG06-2017-MAY

REGION: ALL

12.4 ESITEBISINI.

FROM: DAMBUZA-JOBE BUTCHERY (KPE0016) TO PROFESSOR NYEMBEZI (SYMONS CENTRE) TAXI TERMINAL (KPC0093).

INBOUND ROUTE: DAMBUZA, SITEBHISINI, MR7, MABHIDA (EDENDALE), LANGALIBALELE (LONGMARKET), BOSHOFF.

OUTBOUND FROM: PROFESSOR NYEMBEZI (SYMONS CENTRE) TAXI TERMINAL (KPC0093) TO (DESTINATION): DAMBUZA-JOBE BUTCHERY (KPE0016).

ROÙTE: PIETERMÁRITZ, PINE, MOSES MABHIDA (EDENDALE), MR7, SITEBHISINI, DAMBUZA.

ALTERNATE ROUTING

INBOUND

A. DAMBUZA, SITEBHISINI, MR7, MOSES MABHIDA (EDENDALE), LANGALIBALELE (LONGAMARKET), RETIEF CHURCH.

B. DAMBUZA, SITEBHISINI, MR7, MOSES MABHIDA (EDENDALE), LANGALIBALELE (LONGMARKET), RETIEF, PIETERMARITZ

C. DAMBUZA, SITEBHISINI,MR7, MOSES MABHIDA (EDENDALE), LANGALIBALELE (LONGMARKET), RETIEF PIETERMARITZ, SYMONS, CHURCH, BOSHOFF.

OUTBOUND

A. PIETERMARTZ, WEST STREET BUS?TAXI STATION, WEST, JABU NDLOVU (LOOP). MOSES MABHIDA (EDENDALE), MR7, SITEBHISINI, DAMBUZA.

B. PIETERMÂRITZ, WEST STREÉT BUS/TAXI STATION, WET, BURGER, MOSES MABHIDA (EDENDALE), MR7, SITEBHISINI, DAMBUZA.

C. PIETERMARITZ, WEST STREET BUS/TAXI STATION, WEST, PRINCE ALFRED, CAMPSDRIFT, MOSES MABHIDA (EDENDALE), MR7, SITEBHISINI, DAMBUZA.

RESTRICTIONSTHE OFF-LOADING OF PASSENGERS ALONG MR7 ONLY PERMITTED BETWEEN THE CALUZA ROAD AND MACHIBISA ROAD INTERSECTIONS (INBOUND ROUTE AND OUTBOUND ROUTE). ON THIS SECTION OF THE ROUTE THE LOADING OF PASSENGERS IS NOT PERMITTED.



LGKZNG06-2017-MAY

REGION: ALL

1) Application Number: APP0088604

Applicant: XS MKHWANAZI ID NO. 7412125683086

Association: HLUHLUWE L.AND L.DIST. TAXI OWNERS

ASS

5) Existing Licence Holder: NOT APPLICABLE

ID NO. NOT APPLICABLE

2) Gazette Number: LGKZNG06-2017-MAY

4) Applicant Address: PO BOX 376 HLUHLUWE 3960

Existing Licence Holder Address:

NOT APPLICABLE

7) Type of application: NEW OPERATING LICENCE

9) Vehicle Type: MINIBUS

10) 1 X 13 (SEATED) + 0 (STANDING)

Operating Licence Number: NOTAVAILABLE

11) Region: UMKHANYAKUDE

12.1 ROM HLUHLUWE TAXI RANK TO POINT WITHIN THE PROVINCE OF KZN ONLY. NO PICKING UP OR SETTING DOWN OF PASSENGERS EN ROUTE.

12.2 HLUHLUWE TO MTUBATUBA.

FROM HLUHLUWE TOWN, TURN RIGHT INTO R22 ROAD, PASS MKONGE FARM, TURN LEFT ONTO N2 ROAD, PASS BUSHLANDS AREA, MFEKAYI, CHARTERS CREEK, SHIKISHELA AREA, TURN LEFT ONTO R618 ROAD TO MTUBATUBA TOWN TAXI RANK AND RETURN USING THE SAME ROUTE.

8)

12.3 HLUHLUWE TO EMPANGEN.

I FROM HLUHLUWE TURN RIGHT ONTO R22 ROAD PASS MKONGE FARM, TURN LEFT ONTO N2 ROAD PROCEED TO MTUBA, KWAMSANE, MFOLOZI, MBONAMBI AREA, TURN RIGHT ONTO D249 NSELENI ROAD, PROCEED ONTO D342 ROAD, RICHARDSBAY, TURN RIGHT ONTO N2 ROAD, PASS NSEZI RIVER, TURN RIGHT ONTO R102 ROAD, PASS EMPANGENI RAIL AND BACK.

HLUHLUWE - DURBAN.

2207TM2206LS10146451,KZNBRCEMP000054632

FROM HLUHLUWE TOWN, USING THE SAME ROUTE AS ABOVE ON N2 ROAD, PASS EMPANGENI RAIL, DLANGEZWA, ON R102 ROAD PASS MTHUNZINI TURN LEFT ONTO R66 ROAD, GINGINDLOVU PROCEED TO DOKODWENI, TURN RIGHT ONTO N2 ROAD, TURN LEFT TO TUGELA PLAZA AND RIGHT ONTO 258 ROAD MADADENI, PROCEED TO N2 ROAD, TURN RIGHT ONTO R74 ROAD, TURN RIGHT ONTO D233 ROAD, PROCEED ONTO R102 ROAD, PASS ESHAKA VILLAGE, PROCEED ONTO M4 ROAD BALLITO, PROCEED ONTO N2 ROAD, PASS M43 ROAD TONGAAT, TURN LEFT ONTO M41 ROAD, UMHLANGA ROCKS, RIGHT TO M17 ROAD BEREA CENTRE AND BACK. 2207TM22077Z10146452,KZNBRCEMP000056433

HLUHLUWE TO MKUZE

FROM HLUHLUWE TOWN, TURN ONTO R22 ROAD, TURN LEFT ONTO N2 ROAD, PASS NGWENI, MHLOSINGA, BAYALA, TURN RIGHT TO MKHUZE TAXI RANK AND BACK.

HLUHLUWE - GAUTENG.

2207TM1205GJ10146453,KZNBRCEMP0000056434

FROM HLUHLUWE TOWN, TURN RIGHT ONTO R22 ROAD, TURN RIGHT ONTO N2 ROAD, PASS MKUZE, PONGOLA, PIET RETIEF, PROCEED ONTO R29 ROAD, PASS EMELO, BETHAL, KINROSS, LEANDRA, TURN LEFT ONTO R29 ROAD, TURN RIGHT ONTO N17 ROAD, PASS SPRINGS, BRAKPAN TOLL PLAZA, PROCEED AND PASS GERMISTON, TURN LEFT ONTO N3 ROAD, TURN LEFT ONTO N17 ROAD PASS CLEVELAND, TURN LEFT ONTO RISSIK STREET, TURN RIGHT ONTO DEVILLIERS STREET, LEFT ONTO WANDERERS STREET, ENTERING PARK CITY RANK AND RETURN.

12.4 FROM HLUHLUWE TOWN, USING THE SAME ROUTE AS ABOVE ON N2 ROAD, PASS EMPANGENI RAIL, DLANGEZWA, ON R102 ROAD PASS MTHUNZINI TURN LEFT ONTO R66 ROAD, GINGINDLOVU PROCEED TO DOKODWENI, TURN RIGHT ONTO N2 ROAD, TURN LEFT TO TUGELA PLAZA AND RIGHT ONTO 258 ROAD MADADENI, PROCEED TO N2 ROAD, TURN RIGHT ONTO R74 ROAD, TURN RIGHT ONTO D233 ROAD, PROCEED ONTO R102 ROAD, PASS ESHAKA VILLAGE, PROCEED ONTO M4 ROAD BALLITO, PROCEED ONTO N2 ROAD, PASS M43 ROAD TONGAAT, TURN LEFT ONTO M41 ROAD, UMHLANGA ROCKS, RIGHT TO M17 ROAD BEREA CENTRE AND BACK



LGKZNG06-2017-MAY

REGION: ALL

	REGION: ALL				
12.5	FROM HLUHLUWE TOWN, TURN ONTO R22 ROAD, TURN LEFT ONTO N2 ROAD, PASS NGWENI, MHLOSINGA, BAYALA, TURN RIGHT ONTO ROAD TO MKHUZE TAXI RANK AND BACK				
12.6	FROM HLUHLUWE TOWN, TURN RIGHT ONTO R22 ROAD, TURN RIGHT ONTO N2 ROAD, PASS MKUZE, PONGOLA, PIET RETIEF, PROCEED ONTO R29 ROAD, PASS EMELO, BETHAL, KINROSS, LEANDRA, TURN LEFT ONTO R29 ROAD, TURN RIGHT ONTO N17 ROAD, PASS SPRINGS, BRAKPAN TOLL PLAZA, PROCEED AND PASS GERMISTON, TURN LEFT ONTO N3 ROAD, TURN LEFT ONTO N17 ROAD PASS CLEVELAND, TURN LEFT ONTO RISSIK STREET, TURN RIGHT ONTO DEVILLIERS STREET, LEFT ONTO WANDERERS STREET, ENTERING PARK CITY RANK AND RETURN				
12.7	NHLWATHI TO HLUHLUWE TAXI RANK.				
	FROM NHLWATHI CLINIC P451 ROAD PASS TEBHA, MATSHAMHLOPHE, KWESA MATHONGA TURN ONTO P475 PASS ZIBAYENI TRIBAL, NGODINI AREA AND PASS ZIFUNDENI MACABUZELA AND TURN LEFT AT NGANWINI ONTO R22 ROAD PASS SIMOLO AREA TREE LODGE UMZINENE RIVER AND CROSS N2 ROAD PROCEED AND PASS MKONGE FARM TO HLUHLUWE TAXI RANK AND RETURN.				
12.8	HLUHLUWE TAXI RANK TO HLABISA.				
	FROM HLUHLUWE TAXI RANK TURN RIGHT TO PROCEED TO R22 ROAD PASS MKONGE FARM AND CROSS N2 ROAD PASS TREE LODGE KWASIMOLO AND TURN RIGHT ONTO P475 ROAD PASS ZIEUNDENI SCHOOL NGOODINI AREA, EZIBAYENI TRIBAL, PASS KWESAMATHONGA, KWATEBA AND TURN LEFT ONTO P475 PASS NHLWATHI CLINIC, PROCEED AND PASS SOKESIMBONE STORE CROSS WELA RIVER AND INZIMANENI RIVER PROCEED PASS HLABISA HOSPITAL TO HLABISA TAXI RANK AND RETURN THE SAME ROUTE.				
12.9	HLUHLUWE TAXI RANK TO NONGOMA TAXI RANK.				
	FROM HLUHLUWE TURN RIGHT TO R22 ROAD PASS MKONGE FARM AND CROSS N2 ROAD PASS TREE LODGE TURN RIGHT ONTO P475 ROAD PASS ZIFUNDENI NGODINI AREA ZIBAYENI TRIBAL, MTHWADLANA STORE, EVUKANE AREA CROSS IWELA RIVER AND PROCEED TURN RIGHT ONTO R618 ROAD PASS MVULAZI AREA, BHEKUMTHETHWA, IMONA RIVER TO NONGOMA TAXI RANK AND RETURN TO THE SAME ROUTE.				
12.10	HLUHLUWE TO MBAZWANE TAXI RANK.				
	FROM HLUHLUWE TAXI RANK TURN LEFT ONTO R22 ROAD PASS HLUHLUWE RAILWAY TURN RIGHT & PROCEED ONTO R22 ROAD. PASS FALSE BAY, KWAKAAS, MDUKU, AND MNQOBOKAZI PASS LOWER MKUZE RIVER PROCEED ONTO R22 ROAD TO MBAZWANE TAXI RANK AND RETURN TO THE SAME ROUTE.				
12.11	.MNQOBOKAZI TO HLUHLUWE TAXI RANK				
	FROM MNQOBOKAZI INTO R22 ROAD PASS KWAGIBA SCHOOL, EMADOLWENI KWAMDUKU AREA, MAKHASA TRIBAL, PROCEED AND PASS ISIBHIAYI RIVER, KWAKAAS FARM, FALSE BAY TO HLUHLUWE TOWN AND RETURN TO THE SAME ROUTE.				
12.12	NOMPONDO TO HLUHLUWE TAXI RANK.				
	FROM NOMPONDO STORE ONTO D856 PASS NCEMANE TURN ONTO R22 ROAD PROCEED AND PASS MAZINYWENI, KWABHEJANE, MGANWINI, KWASIMOLO AND CROSS UM ZINENE RIVER PASS TREE LODGE AND CROSS N2 ROAD MKONGE FARM TO HLUHLUWE AND RETURN TO THE SAME ROUTE.				



LGKZNG06-2017-MAY

REGION: ALL

1) Application Number: APP0088614

 Applicant: TL KHAMBULA ID NO. 7204025471088

Association: CATOR-MANOR TAXI ASSOCIATION

5) Existing Licence Holder: NOT APPLICABLE

ID NO. NOT APPLICABLE

2) Gazette Number: LGKZNG06-2017-MAY

4) Applicant Address: 1 FINLYSOL DRIVE HILLARY DURBAN KWA-ZULU NATAL

4004

6) Existing Licence Holder Address: NOT APPLICABLE

7) Type of application: NEW OPERATING LICENCE

9) Vehicle Type: MINIBUS

8) Operating Licence Number: LKNKZN0123617

10) 1 X 15 (SEATED) + 0 (STANDING)

11) Region: DURBAN CENTRAL

12.1 Route 2

Inward Journey- From Rank No. 70 (Durbar Road) Cato Manor to Durban (Victoria Street Taxi Stop) From Rank No. 70 on Durbar Road, along Dunbar Road, right into Wiggins Road, left into Bellair Road, right into Jan Smuts Highway, left into Brickfield Road, left into Randles Road, left into an onramp to the Western Freeway (N3), Eastbound, along the N3,left into anoff-ramp t Berea Road North, roght into Botanic Gardens Road, left into into Berea Road South, into Berea Road, into West Street left into Field Street left intoQueens Street right into Victoria Streeet to the end of point on Victoria Street opposite Soldiers'Way bus Rank.

From Rank No.70 on Dunbar Road along Dunbar Road,left into Booth Roadinto Francois road,left into Umbilo Road [right into Berea Road into West Street OR into Gale Street, right into Moore Road, left into Warwick Avenue { along Warwick Avenue, left into Canongate Road and proceed to Canongate South Taxi Rank}OR {right into West Street}]- left into field street Street, left into Queen Street, right into Victoria Street to the end point on Victoria Street opposite Soldiers Way Bus Rank.

"RESTRICTED FROM PICKING UP ALONG BEREA ROAD SOUTH AND WEST STREET"

12.2 Route 1 Ensimbini (Putney Place) to Durban (Victoria Street Taxi Stop)

From the starting point at the intersection of Nubian Avenue and Putney Place/Stafford Crescent, along Nubian Avenue, left into Borough Road, left into Dunbar Road, right into Wiggins Road, left into Bellair Road, right into Jan Smuths Highway left into Brickfield Road, left into Randles Road, left into an on-ramp to the Western Freeway (N3)Eastbound, along the N3, left into an off-ramp to Bera Road North, right into Botanic Gardens Road, left into Berea Road South, into Berea Road into West Street, left into Field Street, left into Queens Street, right into Victoria Street to the end point of Victoria Street opposite Soldier's Way Bus Rank. ALTERNATIVE From the starting point at the intersection of Nubian Avenue and Putney Place/Stafford Crescent, along Nubian Avenue, right into Borough Road, right into Dunbar Road, left into Booth Road, into Francois Road, left into Umbilo Road (Right into Berea Road into West Street or into Gale Street, right into Moore Road, left into Warwick Avenue (along Warwick Avenue, left into Canonage Road and proceed to Canongate South Taxi Rank} or Right into West Street} left into Field Street, left into Queen Street, right into Victoria Street to the end point on Victoria Street opposite Soldier's Way Bus Rank. INWARD JOURNEY - FROM ENSIMBINI (PUTNEY PLACE) TO DURBAN (CANONGATE SOUTH TAXI RANK)From the starting point at the intersection of Nubian Avenue and Putney Place/stafford Crescent, along Nubian Avenue, left into Borough Road, left into Dunbar Road, right into Wiggins Road, left into an On-Ramp to the Western Freeway(N3), Eastbound, along the N3, left into an Off-Ramp to Berea Road North, into Old Dutch Road, right into Market Road, right into Leopold Street, into Conongate Road and proceed to the end point at Conongate Road south taxi rank.

"RESTRICTED FROM PICKING UP ALONG BEREA ROAD SOUTH AND WEST STREET"
RETURN JOURNEY - FROM CANONGATE SOUTH TAXI RANK (DURBAN) TO: ENSIMBINI (PUTNEY PL.) into Canongate Road, into the Western Freeway, (N3), Westbound left into an off-Ramp to Brickfield Road, left into Brickfield Road, right into Jan Smuth Highway, left into Bellair Road, right into Wiggins Road, left into Dunbar Road, right into Borough Road, right into Nubian Avenue and proceed to the end point at the intersection of Nubian Avenue and Putney Place and Stafford Crescent.

RETURN JOURNÉY - FROM VICTORIA STREET TAXI STOP TO STARTING POINT:ENSIMBINI - PUTNEY PLACE.

From a pick up point on Victoria Street, right into Queen street, right into Russell Street, left into Leopold Street, into Canongate Road, into the Western Freeway (N3), Westbound, left into an Off-Ramp to Brickfield Road, left into Brickfield Road, right into Jan Smuts Highway, left into Bellair Road, right into Wiggins Road, left into Dunbar Road, right into Borough Road, right into Nubian Avenue to the starting point at the intersection of Nubian Avenue and Putney/Stafford Crescent.



LGKZNG06-2017-MAY

REGION: ALL

12.3 0000000

Route 3 INWARD JOURNEY - FROM RANK NO.70 (DUNBAR ROAD) CATO MANOR TO DURBAN 12.4 (CANONGATE SOUTH TAXI RANK)

From Rank No.70 on Dunbar Road, along Dunbar Road, right into Wiggins Road, left into Bellair Road, right into Jan Smuts Highway, left into Brickfield Road, left into Randles Road, left into an On-Ramp to the Western Freeway, (N3), Eastbound, (N3), along the N3,left into an Off-Ramp to Berea Road North, along Berea Road North, into Old Dutch Road, right into Market Road, right into Leopold Street, into Canongate Road and proceed to the end point at Canongate South taxi rank.

RETURN JOURNEY - FROM CANONGATE ROAD SOUTH TAXI RANK (DURBAN) TO STARTING POINT: RANK NO:70 (DURBAR ROAD) CATO MANOR.

Into Canongate Road, into Western Freeway (N3), Westbound, left into an Off-Ramp to Brickfield Road, left into Brickfield Road, right into Jan Smuts Highway, left into Bellair Road, right into Wiggins Road, left into Dunbar Road, along Dunbar Road and proceed to rank no:70 on DunbarRoad.

RETURN JOURNEY - FROM VICTORIA STREET TAXI STOP TO STARTING POINT: RANK NO:70 (DUNBAR

ROAD) CATO MANOR.

From pick up point on victoria Street, right into Queen Street, right into Russel Street, left into Leopold Street, into Canongate Road, into the western Freeway (N3) Westbound, left into an Off-Ramp to Brickfield Road, left into Brickfield Road, right into Jan Smuts Highway, left into Bellair Road, right into Wiggins Road, left into Dunbar Road, along Dunbar Road and proceed to rank no:70 on Dunbar Road.

12.5 Route 4 INWARD JOURNEY - FROM RANK NO:70 (DUNBAR ROAD) TO DURBAN.

From Rank No.70 Dunbar Road, along Dunbar Road, cross over Booth Road, into Ridge view Road, left into Sunderland Road, left into Umkubaan Drive, return along Umkubaan Drive, right into Ridge View Road, Right into Booth road, left into Bellair Road, and proceed along Bellair Road to the rank on Bellair Road, and Proceed along Bellair Road, right into Jan Smuts Highway, left into Brickfield Road, left into Randles Road, left into an On-Ramp to the Western Freeway (N3), Eastbound, Along the N3, left into an Off-Ramp to Berea Road North into Old Dutch Road, Right into Market Street, right into Leopold Street, into Canongate Soth Taxi Rank.

4.1 ALTERNATIVE

Right into Botanic Gardens Road, left into Berea Road South, into Berea Road, into West Street, left into Field Street, left into Queen Street, right into Victoria Street to the end point on Victoria Street opposite Soldiers Way Bus Rank and return as per 4.2 or 4.4

4.2 RETURN JOURNEY

FROM VICTORIA STREET TAXI STOP TO STARTING POINT: RANK NO:70(DUNBAR ROAD) CATO MANOR. From pick up point on Victoria Street, Right into Queen Street, right into Russel Street, left into Leopold Street, into Canongate Road into the Western Freeway(N3), Westbound, left into an Off-Ramp to Brickfield Road, left into Brickfield, right into Jan Smuts Highway, left into Bellair Road, right into Wiggins Road, left into Dunbar Road, along Dunbar Road and proceed to Rank no:70 Dunbar.

4.3 INWARD JOURNEY

Into Gale Street, right into Moore Road, left into Warwick Avenue, [along Warwick Avenue, left into Canongate Road and proceed to Canongate South taxi rank] and return as per 4.2 or 4.4

4.4 OUTWARD JOURNEY.

From Canongate South taxi rank, into Canongate Road, into Western Freeway N3, Westbound, left into Canongate Road, into an Off-Ramp to Brickfield Road, right into Jan Smuts Highway, left into Bellair road proceed left into Booth Road, left into Ridge View Road, left into Sunderland Road, left into Umkubaan Drive, Return along Umkubaan Drive, right into Ridge View Road, Across Booth Road into Dunbar Road and Proceed to rank no:70 on Dunbar Road.



LGKZNG06-2017-MAY

REGION: ALL

1) Application Number: APP0088619

3) Applicant: TL KHAMBULA ID NO. 7204025471088

Association: CATO-CREST TAXI OWNERS

ASSOCIATION

5) Existing Licence Holder: NOT APPLICABLE

ID NO. NOT APPLICABLE

4) Applicant Address:

Gazette Number: LGKZNG06-2017-MAY

1 FINLAYSOL DRIVE HILLARY DURBAN KWA-ZULU NATAL

4004

2)

6) Existing Licence Holder Address:

NOT APPLICABLE

7) Type of application: NEW OPERATING LICENCE

) Type of application. NEW OF ENATING LIGHTICE

8) Operating Licence Number: LKNKZN0124081

10) 1 X 15 (SEATED) + 0 (STANDING)

9) Vehicle Type: MINIBUS11) Region: DURBAN CENTRAL

12.1 ROUTE 1

CATO CREST TO DURBAN

INBOUND (FORWARD)

From approved Taxi rank in Cato Crest (Grammar Road), right into Crompton Road into Molver Road, left into Cato Manor, into Owen Avenue, into Bidstone Road, right into Jan Smuts Highway (M13), into Berea Road North, into Old Dutch Road, right into Market Road, right into Leopold Street, right into Warwick Avenue and proceed turning left into Warwick Avenue / Old Dutch Road Taxi Rank and return as follows.

OUTBOUND (RETURN)

From warwick Avenue / Old Dutch Road Taxi Rank right into Alice Street right into Market Road,right into Canongate Road,into the Western Freeway (N3) into Berea Road South,left into Jan Smuts Highway (M13) left into Bidstone Road,into Owen Avenue,into Cato Manor Road,right into Molver Road,left into Crompton Road,left into Grammar Road and proceed to the Taxi rank on Grammar Road.



LGKZNG06-2017-MAY

REGION: ALL

1) Application Number: APP0088620

Applicant: TL KHAMBULA ID NO. 7204025471088

Association: CATO-CREST TAXI OWNERS

ASSOCIATION

5) Existing Licence Holder: NOT APPLICABLE

ID NO. NOT APPLICABLE

6) Existing Licence Holder Address:

1 FINLAYSOL DRIVE HILLARRY

NOT APPLICABLE

Applicant Address:

DURBAN KWA-ZULU NATAL

4004

7) Type of application: NEW OPERATING LICENCE

8) Operating Licence Number: LKNKZN0118877

Gazette Number: LGKZNG06-2017-MAY

9) Vehicle Type: MINIBUS

10) 1 X 15 (SEATED) + 0 (STANDING)

11) Region: DURBAN CENTRAL

12.1 ROUTE 1

CATO CREST TO DURBAN

INBOUND (FORWARD)

From approved Taxi rank in Cato Crest (Grammar Road), right into Crompton Road into Molver Road, left into Cato Manor, into Owen Avenue, into Bidstone Road, right into Jan Smuts Highway (M13), into Berea Road North, into Old Dutch Road, right into Market Road, right into Leopold Street, right into Warwick Avenue and proceed turning left into Warwick Avenue / Old Dutch Road Taxi Rank and return as follows.

OUTBOUND (RETURN)

2)

4)

From warwick Avenue / Old Dutch Road Taxi Rank right into Alice Street right into Market Road,right into Canongate Road,into the Western Freeway (N3) into Berea Road South,left into Jan Smuts Highway (M13) left into Bidstone Road,into Owen Avenue,into Cato Manor Road,right into Molver Road,left into Crompton Road,left into Grammar Road and proceed to the Taxi rank on Grammar Road.



LGKZNG06-2017-MAY

REGION: ALL

1) Application Number: APP0088621

3) Applicant: TL KHAMBULA ID NO. 7204025471088

Association: CATO-CREST TAXI OWNERS

ASSOCIATION

5) Existing Licence Holder: NOT APPLICABLE

ID NO. NOT APPLICABLE

4) Applicant Address:

Gazette Number: LGKZNG06-2017-MAY

1 FINLYSOL DRIVE HILLARY DURBAN KWA-ZULU NATAL 4004

6) Existing Licence Holder Address:

NOT APPLICABLE

7) Type of application: NEW OPERATING LICENCE

8) Operating Licence Number: LKNKZN0114821

9) Vehicle Type: MINIBUS

10) 1 X 15 (SEATED) + 0 (STANDING)

11) Region: DURBAN CENTRAL

12.1 ROUTE 1

CATO CREST TO DURBAN

INBOUND (FORWARD)

From approved Taxi rank in Cato Crest (Grammar Road), right into Crompton Road into Molver Road, left into Cato Manor, into Owen Avenue, into Bidstone Road, right into Jan Smuts Highway (M13), into Berea Road North, into Old Dutch Road, right into Market Road, right into Leopold Street, right into Warwick Avenue and proceed turning left into Warwick Avenue / Old Dutch Road Taxi Rank and return as follows.

OUTBOUND (RETURN)

2)

From warwick Avenue / Old Dutch Road Taxi Rank right into Alice Street right into Market Road,right into Canongate Road,into the Western Freeway (N3) into Berea Road South,left into Jan Smuts Highway (M13) left into Bidstone Road,into Owen Avenue,into Cato Manor Road,right into Molver Road,left into Crompton Road,left into Grammar Road and proceed to the Taxi rank on Grammar Road.



LGKZNG06-2017-MAY

REGION: ALL

1) Application Number: APP0088623

Applicant: FB NGCONGO ID NO. 6902200520089

Association: MOPHELA ESTON TAXI OWNERS

ASSOCIATION

5) Existing Licence Holder: MD NGCONGO

ID NO. 6403205760085

2) Gazette Number: LGKZNG06-2017-MAY

4) Applicant Address: P O BOX 3 UMLAAS ROAD KWAZULU NATAL 3730

6) Existing Licence Holder Address:

P.O BOX 221 SWEETHOME FARM KWAZULU-NATAL

3740

7) Type of application: DECEASED TRANSFER 8) Operating Licence Number: LGKZN1503001088

9) Vehicle Type: MINIBUS 10) 1 X 15 (SEATED) + 0 (STANDING)

11) Region: DURBAN WEST

12.1 ESTON TAXI RANK (P21, OFF 489) TO RICHMOND RANK NO.2 – NELSON\

FROM APPROVED TAXI RANK AT ESTON (P21), INTO P24, TURN LEFT TO R624 TO RICHMOND, TURN RIGHT TO R56 RICHMOND AND IXOPO MAIN ROAD, TURN LEFT TO SHEPSTONE STREET TO TOWN, TURN RIGHT TO CHILLY STREET, RIGHT INTO NELSON STREET TO APPROVED TAXI RANK IN RICHMOND (CORNER OF CHILLY STREET AND NELSON STREET), DIRECT AND RETURN.

FROM APPROVED TAXI RANK IN RICHMOND (CORNER CHILLY STREET AND NELSON STREET), INTO NELSON STREET, INTO CHILLY STREET, LEFT INTO SHEPSTONE STREET, RIGHT INTO R56 RICHMOND AND IXOPO MAIN ROAD, INTO P24, PROCEED TO APPROVED TAXI RANK IN ESTON (P21), DIRECT AND RETURN

12.2 MOPHELA TO PIETERMARITZBURG

FROM MOPHELA TO APPROVED TAXI RANK IN BERG STREET RANK NO. 2 – BELOW RETIEF STREET.

FROM APPROVED TAXI RANK IN MOPHELA WHICH IS SITUATED AT THE CORNER OF MEYIWA ROAD AND SANKOTSHE AND MOPHELA ROAD, INTO P430, INTO P385, WHICH BECOMES UITKOMST STREET, CROSS OVER TO VAN DE PLANK SQUARE (PICK UP PASSENGERS ONLY, NO OFF LOADING PASSENGERS), BACK ONTO R103 TOWARDS UMLAAS ROAD, TURN RIGHT INTO R603, TOWARDS UMLAAS ROAD AND JOIN N3, TURN LEFT INTO CHURCH STREET / OLD GREYTOWN ROAD (R33), TURN RIGHT INTO EAST STREET, TURN LEFT INTO PIETERMARITZ STREET, TURN RIGHT INTO PINE STREET, TURN RIGHT INTO BERG STREET, TO THE RANK AT THE CORNER OF RETIEF AND BERG STREET, DIRECT AND RETURN.

FROM APPROVED TAXI RANK IN BERG STREET (RANK NO.2) TO APPROVED TAXI RANK IN MOPHELA.

FROM BERG STREET RANK (NO. 2), RIGHT INTO EAST STREET, WHICH BECOMES ECHO ROAD, INTO AND ALONG ORTHMANN ROAD, INTO AND ALONG N3, INTO P385 AND INTO P430 AND PROCEED TO APPROVED TAXI RANK IN MOPHELA (AT THE CORNER OF MEYIWA ROAD AND SANKONTSHE AND MOPHELA ROAD), DIRECT AND RETURN.

12.3 FROM APPROVED TAXI RANK IN ESTON (P21), TURN INTO R603, MID ILLOVO, PROCEED TO TAXI RANK AT SPAR, PASS ISMONT JABULA STORE AND KWA MATHIKANI STORE, DIRECT AND RETURN

FROM APPROVED TAXI RANK IN MID ILLOVO, INTO R603, PROCEED TOWARDS APPROVED TAXI RANK IN ESTON (P21), DIRECT AND RETURN



LGKZNG06-2017-MAY

REGION: ALL

12.4 FROM ESTON TAXI RANK (P21) TO ISIPINGO

INBOUND.

FROM APPROVED TAXI RANK AT ESTON (P21) INTO UMBUMBULU ROAD (R603), TURN LEFT AT FOLWENI OFF-RAMP AND INTO ISIPINGO, AT INTERSECTION OF ISIPINGO MAIN ROAD, TURN LEFT INTO ISIPINGO TAXI RANK, OPPOSITE ISIPINGO RAILWAY STATION, DIRECT AND RETURN

OUTBOUND.

FROM APPROVED TAXI RANK IN ISIPINGO (OPPOSITE ISIPINGO RAILWAY STATION), TURN RIGHT INTO ISIPINGO INTERSECTION AND PROCEED TOWARDS UMBUMBULU ROAD (R603) AND PROCEED TO APPROVED TAXI RANK AT ESTON (P21), DIRECT AND RETURN.

12.5 ESTON TAXI RANK TO CAMPERDOWN

FROM APPROVED TAXI RANK AT ESTON CORNER OF D72 AND R603 TURN RIGHT AT R603, PICK UP PASSENGERS AT 1 THALA TREVERTON FARM, INGOMANKULU, KILLARNEY AND THEN TURN RIGHT TO D103 OLD MAIN ROAD TO CAMPERDOWN CROSS OVER TO VANDER PLAK SQUARE PROCEED TO CAMPERDOWN TAXI RANK, DROP OFF AND PICK UP PASSENGERS TO ESTON TAXI RANK.

- 12.6 FROM APPROVED TAXI RANK AT MOPHELA TURN LEFT TO MR430 MAIN ROAD, TURN RIGHT TO HAMMARSDALE MAIN ROAD (M50N) PASS HAMMARSDALE INDUSTRIAL AREA PROCEED AND TURN RIGHT TO N3 STRAIGHT TO DURBAN, DROP PASSENGERS AT BRICKFIELD, PROCEED TO TOLLGATE INTO TOLLGATE ROAD. AFTER TOLLGATE ROAD AT THE BUS STOP, DROP PASSENGERS THEN TURN RIGHT TO CENTENARY ROAD DROP PASSENGERS AT BEREA ROAD (STATION) THEN TURN TO SYDNEY ROAD, TURN LEFT TO WEST STRAAT TO THEATRE LANK (STAND NO 137) MOPHELA TAXI RANK OFF AND LOAD PASSENGERS.
- 12.7 FROM APPROVED TAXI RANK AT MOPHELA TURN LEFT TO MR430 MAIN ROAD TURN RIGHT TO HAMMARSDALE MAIN ROAD (M50N) AND PASS GEORGEDALE RIGHT TO N3 TO DURBAN, TURN LEFT TO M13 OFF RAMP TO PINETOWN TURN LEFT TO OLD MAIN ROAD, CROSS THE ROBOT THEN DROP PASSENGERS AT THE BUS STOP OPPOSITE MIDAS (NORTHLANE BUILDING) THE TURN BACK TO MOPHELA TAXI RANK.
- 12.8 FROM APPROVED TAXI RANK AT ESTON TURN RIGHT TO D72 THEN TURN LEFT TO MR430 PASS MOPHELA, SANKONTSHE, TURN RIGHT TO HAMMERSDALE MAIN ROAD (M50N) PASS GEORGEDALE, HAMMERDALE INDUSTRIAL AREA, STRAIGHT TO N3, TURN RIGHT TO DURBAN, TURN LEFT TO M13 OLD MAIN ROAD PINETOWN AND CROSS ANDERSON ROAD AFTER ROBOT AT THE BUS STOP OPPOSITE MIDAS AT (NORTHLANE BUILDING) DROP PASSENGERS THEN TURN BACK AT ESTON TAXI RANK.
- 12.9 FROM APPROVED TAXI RANK AT ESTON TURN RIGHT TO D72 AND TURN LEFT TO MR430 PASS MOPHELA, SANKONTSHE, GEORGEDALE AND HAMMERSDALE (M50N) INDUSTRIAL AREA STRAIGHT TO N3 DRIVE TO OFF LOADING AT BRICKFIELD BUS STOP, PROCEED TO TOLL GATE AND THEN CROSS TILL GATE ROAD AND DROP PASSENGERSK, THEN TURN LEFT TO SYDNEY ROAD, TURN LEFT TO WEST STREET, TURN LEFT TO BROOK STREET, THEN RIGHT TO THEATRE LANE (STAND NO 137) MOPHELA ESTON RANK OFF LOAD AND LOAD PASSENGERS, THEN TURN BACK AND JOIN WEST STREET. TURN LEFT TO RUSSEL STREET THEN BACK TO ESTON TAXI RANK.
- 12.10 FROM APPROVED TAXI RANK AT ESTON AT D72 TURN RIGHT TO R603 TURN RIGHT TO D103 OLD MAIN ROAD CAMPERDOWN, CROSS OVER TO VANDER PLANK SQUARE PROCEED TO CAMPERDOWN TAXI RANK PICK UP AND DROP OFF PASSENGERS, BACK ONTO R103 TOWARDS UMLAAS ROAD AND JOIN N3 TURN LEFT INTO CHURCH STREET OLD GREYTOWN ROAD R33 TURN RIGHT INTO EAST STREET, RETIEF AND BERG STREET (EMATSHENI) PICK UP PASSENGERS AND RE-TURN. FROM APPROVED TAXI RANK IN BERG STREET (RANK N02) TO APPROVED TAXI RANK IN MOPHELA.
- 12.11 FROM ESTON RANK (P21) TO MOPHELA.

OUTBOUND: FROM APPROVED TAXI RANK IN ESTON (P21), TURN RIGHT INTO (D72) MOPHELA ROAD, VIA NJOBOKAZI DRIVE, PROCEED TO MOPHELA TAXI RANK (P430).

ALTERNATIVELY, TURN RIGHT TO MEYIWA ROAD TO MCOYI AT MPUMALANGA TAXI RANK, DIRECT AND RETURN.

INBOUND: FROM APPROVED TAXI RANK IN MOPHELA (430), INTO MOPHELA ROAD VIA NJOBOKAZI, INTO P489, PROCEED TOWARDS TAXI RANK AT ESTON (P21).



LGKZNG06-2017-MAY

	SALE	rovince of KwaZulu-Natal		REGION: ALL			
1)	Application Nu	mber: APP0088634	2)	Gazette Number: LGKZNG06-2017-MAY			
3)	Applicant: EB I ID NO. 7102015 Association: H		4)	Applicant Address: PO BOX 78 THORNVILLE PIETERMARITZBURG 3760			
5)	Existing Licence ID NO. NOT AP	ce Holder: NOT APPLICABLE PLICABLE	6)	Existing Licence Holder Address: NOT APPLICABLE			
7)	Type of applica	ation: NEW OPERATING LICENCE	8)	Operating Licence Number: NOTAVAILABLE			
9)	9) Vehicle Type: MINIBUS		10)	1 X 15 (SEATED) + 0 (STANDING)			
11)	Region: UMGU	NGUNDLOVU					
12.1	VIA P117, P	HOPEWELL TO DURBAN INBOUND (OUTBOUND) FROM (ORIGIN): HOPEWELL TAXI RANK P117 (KPX0 VIA P117, P338, N3 (P400, MR1-1, N3) TO (DESTINATION): DURBAN OUTBOUND (RETURN) FROM (ORIGIN): DURBAN VIA N3, P338, P117 TO (DESTINATION): HOPEWELL TAXI RANK P117 (KPX001)					
12.2	HOPEWELI	HOPEWELL TO MATATIELE.					
	SHEPSTON	INBOUND FROM: HOPEWELL TAXI RANK P117 (KPX0001) VIA P117, P338, MR5, DURBAN, CHILLEY SHEPSTONE, RETURN SHEPSTONE, MR5, (N2) TO MATATIELE. OUTBOUND FROM: MATATIELE VIA (N2), MR5, SHEPSTONE, RETURN SHEPSTONE, CHILLEY, DU		ΓΙΕLE. NE, RETURN SHEPSTONE, CHILLEY, DURBAN,			
12.3		MR5, P388, P117 TO (DESTINATION): HOPEWELL TAXI RANK P117 (KPX0001). HOPEWELL TO PIETERMARITZBURG.					
	INBOUND F COLLEGE, N OUTBOUNE PIETERMAR P117 (KPX0	INBOUND FROM: HOPEWELL TAXI RANK P117(KPX0001) VIA P117, P338, MR5, RICHMOND, ALEXANDRA, COLLEGE, WEST, BERG TO BERG STREET RANK NO.4-JAMES TO EAST(KPC0027). OUTBOUND FROM: BERG STREET RANK NO.4-JAMES TO EAST (KPC0027) VIA BERG, EAST, PIETERMARITZ, WEST, COLLEGE, ALEXANDRA, RICHMOND, MR5,P338, P117 TO HOPEWELL TAXI RANK P117 (KPX001). CONDITIONS: NO PICKING UP OR SETTING DOWN OF PASSENGERS BETWEEN EAST AND FOXHILL ON					
		VARD AND RETURN TRIPS.					



LGKZNG06-2017-MAY

REGION: ALL

1) Application Number: APP0088639

 Applicant: MA ZONDI ID NO. 7104075405087

Association: IMBALI UNIT 1&2 TAXI ASSOCIATION

5) Existing Licence Holder: NOT APPLICABLE ID NO. NOT APPLICABLE

7) Type of application: NEW OPERATING LICENCE

9) Vehicle Type: MINIBUS

11) Region: UMGUNGUNDLOVU

2) Gazette Number: LGKZNG06-2017-MAY

4) Applicant Address: P O BOX 22191 SOUTHGATE PM BURG 3200

6) Existing Licence Holder Address: NOT APPLICABLE

8) Operating Licence Number: LKNKZN0111391

10) 1 X 14 (SEATED) + 0 (STANDING)



LGKZNG06-2017-MAY

REGION: ALL

12.1 ROUTE 1

IMBALI 1&2 (VIA FJSITHOLE OR MTHOMBOTHI)

FROM (ORIGIN): Mathunga Road Terminus (KPE0002)
TO(DESTINATION): Slatter Street Taxi Terminal(KPC0023)

ROUTE: Mathunga, Sinkwazi, F.J. Sithole, Sutherland,

Moses Mabhida (Edendale),Longmarket (Langalibalele),Retief,Pietermaritz,Slatter

OUTBOUND:

FROM(ORIGIN) : Slatter Street Taxi Terminal (KPC0023) TO(DESTINATION): Mathunga Road Terminas (KPE0002)

ROUTE: Pietermaritz,Pine,Moses Mabhida Edendale0,

Sutherlands, F.J. Sithole, Sinkwazi, Mathunga

ALTERNATIVE ROUTE

A. Mathunga, Sinkwazi, Mbhelebhele,Sikale,Mthombothi,Sibhubhu, Surtherland,Noses Mabhuda(Edendale),Langalibalele(Longmarket), Retief,Pietermaritz

OUTBOUND:

- A.1 Pietermaritz, West Street Bus/Taxi Station, West, Loop, Edendale, Sutherland, F.J. Sithole, Sinkwazi, Mathunga
- A.2 Pietermaritz,West Street Bus/Taxi Station,West,Burger,Edendale,Sutherland F.J.Sithole,Sinkwazi,Mathunga
- A.3 Pietermaritz,West Street Bus/Taxi Station,West,Prince Alfred, Campdrift,Edendale,Sutherland,F.J.Sithole,Sinkwazi,Mathunga
- B.1 Pietermaritz, West Street Bus/Taxi Station Station, West, Loop, Edendale, Sutherland, Sibhubhu, Mthombothi, Sikale, Mbhelembhele Sinkwazi, Mathunga
- B.2 Pietermaritz,West Street Bus/TaxiStation,West,Burger,Edendale Sutherland,Sibhubhu,Mthombothi,Sikale,Mbhelembhele,Sikwazi Mathunga
- B.3 Pietermaritz, West StreetBus/Taxi Station, West, Prince Alfred, Campdrift, Edendale, Sutherland, Sibhubhu, Mthombothi, Sikale Mbhelembhele, Snkwazi, Mathunga



LGKZNG06-2017-MAY

REGION: ALL

12.2 ROUTE 1

IMBALI 1&2 (VIA MBABAZANE ROAD)

INBOUND

FROM(Origin : Mathunga Road Terminus (KPE0002) TO(Destination) : Slatter Street Taxi Terminal(KPC0023)

ROUTE : Mathunga, Mbabazane, Ncema, Sutherland, Moses

Mabhida(Edendale), Longmarket (Langalibalele),

Retief, Pietermaritz, Slatter

OUTBOUND:

FROM (ORIGIN) : Slatter Street Taxi Terminal (KPC0023) TO (DESTINATION): Mathunga Road Terminus(KPE0002)

ROUTE : Pietermaritz, Pine, Moses Mabhida (Edendale)

Sutherland, Ncema, Mbabazane, Mathunga

ALTERNATIVE ROUTES

INBOUND

A.Mathunga, Mbabazane, Ncema, Surtherland, Edendale, Newport, Palfram,

Buntine, Newport, Edendale, Langalibalele (Longmarket, Retief,

Pietermaritz

OUTBOUND:

A. Pietermaritz, West Street Bus/Taxi

Station, West, Loop, Edendale, Newport, Buntine, Palframan, Edendale

Sutherland, Ncema, Mbabazane, Mathunga



LGKZNG06-2017-MAY

REGION: ALL

12.3 ROUTE 1-

IMBALI 1&2(VIA HLOKOHLOKO ROAD)

INBOUND

FROM : Mathunga Road Terminus (KPE0002)
TO : Slatter Street Taxi Terminal(KPC0023)

ROUTE :Mathunga,Hlokohloko,Sigwaca,Hlakanyathi Nkwazi,Ntengu,Ntiyane,Nqimfi,Thendele, Nkombe,Nkwazi,Mpala,Sinkwazi,Mbhelembhele Nogwaja,Mpunzi,Nxala,Willofontein,F.J.Sithole Sutherland,Moses Mabhida(Edendale),Longmarket (Langalibalibalele),Retief,Pietermaritz,Slatter

OUTBOUND:

FROM(ORIGIN): Slatter Street Taxi Terminal (KPC0023) TO(DESTINATION): Mathunga Road Terminal(KPE0020)

ROUTE

: Pietermaritz,Pine,Moses Mabhida (Edendale)Sutherland,F.J.Sithole, Willofontein,Nxala,Mpunzi,Nogwaja Mbhelebhele,Sinkwazi,Mpala,Nkwazi Khombe,Thendele,Nqomfi,Ntiyane,Ntengu,Nkazi Hlalanyathi,Sigwaca,Hlokohloko,Mathunga

ALTERNATIVE ROUTE

A. Mathunga,Hlokohloko,Sigwaca,Hlakanyathi Nkwazi,Ntengu,Ntiyane,Nqomfi,Thendele Khombe,Nkwazi,Mpala,Sinkwazi,Mbhelembhele,Nogwaja Mpunzi,Nxala,Nkonka,Willowfontein,F.J.Sithole, Sutherland,Moses Mabhida(Edendale),Longmarket (Langalibalele),Retief,Pietermaritz,Slatter

INBOUND

OUTBOUND:

A. Pitermaritz,Pine,Moses Mabhida(Edendale) Sutherland,F.J.Sithole,Willowfontein,Nkonka,Nxala, Mpunzi,Nogwaja,Mbhelembhele,Sinkwazi,Mpala,Nkwazi,Khombe,Thendele Nqomfi,Ntiyane,Ntengu,Nkazi,Hlalanyathi,Sigwaca,Hlokohloko, Mathunga



LGKZNG06-2017-MAY

REGION: ALL

1)	Application Number: APP0088643	2)	Gazette Number: LGKZNG06-2017-MAY
3)	Applicant: DC NXUMALO	4)	Applicant Address:
	ID NO. 7302016283080		P O BOX 1851

Association: NONGOMA TAXI ASSOCIATION

P O BOX 1851 NONGOMA KWA-ZULU NATAL 3950

5) Existing Licence Holder: NOT APPLICABLE

ID NO. NOT APPLICABLE

6) Existing Licence Holder Address: NOT APPLICABLE

7) Type of application: NEW OPERATING LICENCE

8) Operating Licence Number: LGKZN0803000280

9) Vehicle Type: MINIBUS

10) 1 X 15 (SEATED) + 0 (STANDING)

11) Region: ZULULAND

- 12.1 FROM NONGOMA TO ULUNDI AND RETURN

 12.2 FROM NONGOMA TO MANDINI AND RETURN
- 12.3 FROM NONGOMA TO HLABISA AND RETURN
- FROM AN APPROVED NONGOMA TAXI RANK, TURN RIGHT TO NONGOMA MAIN ROAD INTO R66, PROCEED ALONG R66 AND PASS ULUNDI AND MELMOTH (NO DROP OR PICK UP WILL BE MADE). PROCEED INTO R34 AND PASS NDUNDULU AND TURN RIGHT INTO R66 AND PASS ESHOWE. FROM ESHOWE TOWN TURN LEFT TO TOTAL GARAGE (WHICH IS REFRESHMENT AREA. NO DROP OR PICK UP WILL BE MADE). PROCEED ALONG R66 AND PASS GINGINDLOVU (NO DROP OR PICK UP WILL BE MADE), AND PROCEED TO DOKODWENI N2 ON-RAMP TURN RIGHT AND JOIN N2 TOLL ROAD, PASS THROUGH UMVOTI PLAZA AND PASS BALLITO AND TURN INTO RIGHT INTO M4 (DROP MAY BE MADE, NO PICKUPS), AND PROCEED ALONG M4 TO DURBAN INTO ORDINANCE ROAD, TURN LEFT INTO SOLDIERS WAY (DROP OFF AT THE KINGS GATE), TURN RIGHT INTO LEOPOLD ROAD REACHING WARWICK AVENUE, TURN RIGHT AND (DROP CAN BE MADE AT MARKET, NO PICK-UPS. PROCEED TO ALBERT ROAD AND TURN RIGHT TO UMNGENI ROAD, AND EXIT LEFT TO OSBORNE STREET AT THE APPROVED TAXI RANK. OFF LOAD, LOAD AND RETURN ALONG THE FORWARD ROUTE IN REVERSE.

ALTERANTIVE ROUTE

FROM APPROVED TAXI RANK IN NONGOMA FOLLOW ROUTE AS PER NO.1 ABOVE UP TO BALLITO, PROCEED ALONG N2 TOLL ROAD THROUGH UMVOTI PLAZA AND EXIT TO R102 AT THE GATEWAY MALL TO UMNGENI ROAD, TURN LEFT AND DROP OFF AT THE DURBAN STATION, PROCEED TO LEOPOLD ROAD AND DROP OFF AT KING'S GATE AND PROCEED ALONG AS DETAILED ABOVE.

ALTERNATIVE ROUTE

FROM APPROVED TAXI RANK IN NONGOMA, PROCEED TO N2 TOLL ROAD, EXITING LEFT INTO N3. PROCEED ALONG N3, EXIT TO M13. DROP-OFF AT ENGEN GARAGE, CROSS OVER TO WARWICK AVENUE, INTO ALICE ROAD (DROP WILL BE MADE AT GREY STREET), PROCEED TO AN APPROVED RANK AT OSBORNE STREET AND RETURN ALONG ROUTE NUMBER 1 ABOVE.

- 12.5 FROM NONGOMA TAXI RANK, TURN LEFT INTO R618, PROCEED ALONG R618 TO NGOME (DROP ONLY), AND TURN LEFT INTO R69, AND CROSS OVER TO R33 ALONG VRYHEID. PROCEED ALONG R33 AND BLOOD RIVIER T-JUNCTION TURN RIGHT INTO R34 PROCEED ALONG R34 TO UTRECHT (DROP CAN BE MADE ONLY). PROCEED ALONG R34 AND PASS OSIZWENI AND MADADENI (NO DROP ONLY) AND PROCEED TO NEWCASTLE, INTO NEWCASTLE TAXI RANK. OFF LOAD, LOAD AND RETURN ALONG THE FORWARD ROUTE IN REVERSE.
- 12.6 FROM NONGOMA TAXI RANK, TURN LEFT INTO R618, PROCEED ALONG R618 TO NGOME (DROP CAN BE MADE ONLY), PROCEED ALONG R618 AND TURN LEFT INTO R69, PROCEED ALONG TO VRYHEID TAXI RANK. OFFLOAD, LOAD AND RETURN ALONG FORWARD ROUTE IN REVERSE.
- 12.7 FROM NONGOMA TAXI RANK, TURN RIGHT INTO R66, PROCEED ALONG R66 AND PASS MAHLANGASI (DROP CAN BE MADE), AND PROCEED TO MAGUDU ALONG R66, AT THE T JUNCTION TURN LEFT ALONG N2 ROAD, ENTERING TOWN, AND TURN RIGHT TO THE APPROVED TAXI RANK IN PONGOLA. OFF-LOAD, LOAD AND RETURN ALONG FORWARD ROUTE IN REVERSE.



LGKZNG06-2017-MAY

REGION: ALL

- 12.8 FROM NONGOMA TAXI RANK, TURN LEFT TO MAIN ROAD AND PROCEED TO THE JUNCTION AND TAKE RIGHT ALONG R618 AT SIPHAMBANWENI, TURN LEFT ALONG P234, AND PASS EKUTHOKOZENI (PICK-UPS IS MADE SUBJECT TO CONDITION 5 BELOW), PROCEED ALONG P234 TO N2 AND CROSS OVER TO N2 TO MKHUZE MAIN ROAD AND TURN LEFT TO APPROVED TAXI RANK AT MKHUZE. OFFLOAD AND LOAD RETURN ALONG THE FORWARD ROUTE IN REVERSE.
- 12.9 FROM NONGOMA TAXI RANK TURN LEFT TO THE MAIN ROAD AT THE JUNCTION TURN RIGHT ALONG R618, AND PASS ALONG BUXEDEN AND HLABISA (NO PICK AND DROP MADE), PROCEED TO MATUBATUBA, AT THE N2 JUNCTION, TURN RIGHT INTO N2 AND PROCEED TO RICHARDS BAY (DROP IS MADE, NO PICKUPS). PROCEED ALONG R34 TO EMPANGENI AND DROP OFF ONLY PASSENGERS AT 'B' RANK AND PROCEED TO 'A' RANK. OFF-LOAD, LOAD AND RETURN ALONG THE FORWARD ROUTE IN REVERSE

ALTERNATIVE ROUTE

FROM NONGOMA TAXI RANK, TURN RIGHT ALONG R66 AND PASS ULUNDI (NO PICK OR DROP) AND PROCEED TO MELMOTH ALONG R66 AND DROP WILL BE MADE ONLY. PROCEED ALONG R34 TO NDUNDULU (DROP ONLY), AND PROCEED ALONG R34 TO EMPANGENI. OFFLOAD AND LOAD AT EMPANGENI 'A' RANK AND RETURN ALONG THE FORWARD ROUTE IN REVERSE.

- 12.10 FROM NONGOMA APPROVED TAXI RANK, TURN LEFT AT JUNCTION, TURN RIGHT INTO R618, PROCEED ALONG R618 INTO R69. PROCEED ALONG R69 AND PASS VRYHEID AND CROSS OVER INTO R33; AT BLOOD RIVIER T JUNCTION TURN RIGHT INTO R34, AND PASS UTRECHT AND NEWCASTLE (NO PICK UP OR DROP WILL BE MADE). AT NEWCASTLE TURN RIGHT INTO N11. PROCEED ALONG N11 TO VOLKRUST (REFRESHMENT POINT) (NO PICK UP PICK), TURN LEFT INTO R23 AND PROCEED TO STANDERTON, HEIDELBERG AND BALFOUR (DROP CAN BE MADE, NO PICKS UPS), AND PROCEED INTO N3 SUBWAY AND TURN RIGHT INTO N3. PROCEED ALONG N3 TO JOHANNESBURG, AND PASS BOKSBURG, VOSLOORUS (NO PICK OR DROP) AND TURN LEFT INTO M2. PROCEED ALONG M2 AND TURN LEFT INTO RISSIK STREET, INTO WOLMARANS STREET, TURN RIGHT INTO WANDERERS STREET AND TURN LEFT INTO AN APPROVED TAXI RANK. OFFLOAD AND LOAD AND RETURN ALONG THE FORWARD ROUTE IN REVERSE.
- 12.11 FROM APPROVED TAXI RANK IN NONGOMA, TURN RIGHT INTO R66, PROCEED ALONG R66 AND PASS HOLINYOKA (DROPPING ONLY), TURN LEFT TO L428 TO EZIMPISINI AREA (DROPPING ONLY) AND RETURN TO R66, PROCEEDING ALONG R66 TO DENGE AREA (DROP ONLY), TURN RIGHT INTO D1819 TO KWA-MINYA AREA, INTO R618, TURN RIGHT TO NONGOMA TOWN 2 INTO R66 AND PROCEED TO KWA-GOMONDO AREA, TURN LEFT ALONG D1818 AND PROCEED TO KWAMPUNZA AREA AND RETURN TO R66. PROCEED ALONG R66 TO ESIGANGENI AREA AND TURN RIGHT INTO D1821 TO PHANGODE AND RETURN TO R66. PROCEED ALONG R66 TO MFEMFENI AREA, TURN LEFT INTO P703 TO MATHENI AREA AND UKHUKHO AND RETURN TO R66. PROCEED ALONG R66 TO KWA-MUSI AREA AND TO MFOLOZI APPROVED TAXI RANK AND RETURN ALONG THE FORWARD ROUTE IN REVERSE.



DIRECT AND RETURN.

AND RETURN.

12.4

GAZETTE

LGKZNG06-2017-MAY

REGION: ALL

1)	Application Number: APP0088645	2)	Gazette Number: LGKZNG06-2017-MAY		
3)	Applicant: BW MBUYAZI ID NO. 6202015666080 Association: NHLABANE TAXI ASSOCIATION	4)	Applicant Address: P.O. BOX 10790 MEERENSEE 3901		
5)	Existing Licence Holder: NOT APPLICABLE ID NO. NOT APPLICABLE	6)	Existing Licence Holder Address: NOT APPLICABLE		
7)	Type of application: NEW OPERATING LICENCE	8)	Operating Licence Number: NOTAVAILABLE		
9)	Vehicle Type: MINIBUS	10)	1 X 15 (SEATED) + 0 (STANDING)		
11)	11) Region: UTHUNGULU				
12.1	FROM SOKHULU TAXI RANK INTO ZM 350, TURN AND RETURN.	I RIGHT T	O N2-R102 TO MTUBATUBA TAXI RANK DIRECT		
12.2	2. FROM SOKHULU TAXI RANK INTO ZM 350, CC MBONAMBI TAXI RANK, DIRECT AND RETURN.	NTINUE \	WITH ZM 350 AND CROSS N2 R102 TO KWA-		
12.3	3. FROM SOKHULU TAXI RANK INTO ZM350, TUF D1559, TURN RIGHT INTO RBM ROAD, CONTINU ONLY, ANGLERS ROD, RIGHT TO JOHN ROSS PA	E WITH P	515, VIA MEERENSEE, DROP PASSENGERS		

4. FROM SOKHULU TAXI RANK INTO ZM350, LEFT TO P515, RIGHT TO RBM ROAD, VIA MEERENSEE, DROP PASSENGERS ONLY, ANGLERS ROD, CONTINUE WITH R34 TO EMPANGENI, A-RANK, DIRECT



LGKZNG06-2017-MAY

REGION: ALL

1) Application Number: APP0088646

Applicant: PE DLAMINI ID NO. 7504035330087

Association: INKANYEZI TAXI ASSOCIATION

5) Existing Licence Holder: NOT APPLICABLE

ID NO. NOT APPLICABLE

2) Gazette Number: LGKZNG06-2017-MAY

4) Applicant Address: P O BOX 587 CATO-RIDGE KWA-ZULU NATAL

Existing Licence Holder Address:

NOT APPLICABLE

7) Type of application: NEW OPERATING LICENCE 8) Operating Licence Number: NOTAVAILABLE

9) Vehicle Type: MINIBUS 10) 1 X 14 (SEATED) + 0 (STANDING)

11) Region: UMGUNGUNDLOVU

12.1 INKANYEZI PIETERMARITZBURG (VIA DURBAN ROAD).

ROUTE 1INBOUND FROM: INKANYEZI TERMINUS- P566 OFF MSUNDUZI (KPX0065) VIA P566 TO END TO P566, RETURN P566, UNNAMED ROAD TO ASIZENZELE SCHOOL, RETURN P566, P477- N3 OR P1-5, CB DOWNES, MARKET, N3-DURBAN, COMMERCIAL, LONGMARKET, RETIEF, BERG.

TO: BERG STREET RANK NO.3: PATON TO JAMES (KPX0065) OUTBOUND (RETURN)FROM (ORIGIN): BERG STREET RANK NO.3? PATON TO JAMES (KPX0065) VIA BERG, EAST, CHURCH, GUMTREE, WILLOW, FITZSIMMONDS, OHRTMANN, N3, P477, P566 TO INKANYEZI TERMINUS- P566 OFF MSUNDUNZI (KX0065)

MKUZE - CARLTONVILLE, 22077Z1205GJ10054689, KZNBRCEMP00300062.

ROUTE 21: FROM MKUZE TO CARLTONVILLE TURN LEFT KELBE ROAD TURN RIGHT EAGLE ROAD TO RIGHT TO KINGFISH ROADTURN RIGHT N2 STRAIGHT TO PONGOLA, PIET RETIEF ERMELO TURN RIGHT EAGLE ROAD TO RIGHT TO KINGFISH TURN RIGHT TO R23 TURN LEFT TO R21 MKUZE - JOHANNESBURG, 22077Z1205GJ10054691, KZNBRCEMP00300063 ROUTE 22:FROM APPROVED TAXI RANK IN MKUZE TO PARK CITY IN JOHANNESBURGTURN LEFT KLEBE ROAD TURN RIGHT EAGLE ROAD TURN RIGHT TO KINGFISH TURN TO N2 STRAIGHT TO PONGOLA, PIET RETIEF, EMELO TURN RIGHT R23 TURN LEFT R21 TURN RIGHT R11 TURN LEFT MURRAY STREET R29 TO BETHAL, TURN LEFT R29 TRIOCHARD KINROS ALENDRA, AND SPRINGS N17 TURN RIGHT VYFDELAAN R29 TURN RIGHT R51 PAUL KRUGER HOOFWEG TURN LEFT TO BENONI R29 TURN LEFT TO BENONI TAXI RANK TURN TO PIANTATION STREET M2, TURN LEFT TO RISSIK TURN RIGHT DIVILLERS TO PARK CITY IN JOHANNESBURG OR TUEN LEFT JEOXLOVO TURN LEFT TO WOLMARNE AND TURN LEFT HARRISION TO DEVILLERS TO PARK CITY IN JOHANNESBURG AND RETURN.

12.2 INKANYEZI - PIETERMARITZBURG (VIA CHURCH STREET)ROUTE 2 INBOUNFROM: INKANYEZI TERMINUS P56 OFFMSUNDUZI (KPX0065) VIA P566 TO END OFF P566, P477 - N3OR P1 - 5, CB DOWNES,MARKET,N3-OHRTMANN,FITSIMMONDS,WILLOW,GUMTREE, CHURCH,RETIEF,BERG TO BERG STREET RANK NO.3 - PATON TO JAMES (KPC0026).

OUTBOUND (RETURN)

FROM(ORIGIN):BERG STREET RANK NO.3 - PATON TOJAMES (KPC0026)VIA BERG ST,CHURCH,GUMTREE,WILLOW,FITZSIMMONDS,OHRTMANN,N3,P477,P566 TO INKANYEZI TERMINUS P56 OFF MSUNDUZI (KPX0065).



LGKZNG06-2017-MAY

REGION: ALL

1) Application Number: APP0088649

Applicant: NF NDHLELA ID NO. 4511120451085

Association: POMEROY TAXI ASSOCIATION

2) Gazette Number: LGKZNG06-2017-MAY

4) Applicant Address: P.O. BOX 2011 POMEROY KWAZULU-NATAL

3020

5) Existing Licence Holder: NOT APPLICABLE

ID NO. NOT APPLICABLE

6) Existing Licence Holder Address:

NOT APPLICABLE

7) Type of application: NEW OPERATING LICENCE

8) Operating Licence Number: NOTAVAILABLE

9) Vehicle Type: MINIBUS

10) 1 X 15 (SEATED) + 0 (STANDING)

11) Region: UMZINYATHI

APPROVED ROUTES POMEROY TAXI ASSOCIATION POMEROY TO JOHANNESBURG: 12.1 ALTERNATIVE 1 FROM: POMEROY TAXI RANK (SHEPSTONE STREET) TURN RIGHT INTO R33 POMEROY FOLLOW R33 TO HELPMEKAAR, FOLLOW R33 TO WILSON STREET, DUNDEE, FROM WILSON ST TURN LEFT INTO VICTORIA STREET (R68), FROM VICTORIA STREET TURN RIGHT INTO KARL LANDMAN STREET (R68), FROM KARL LANDMAN STREET FOLLOW R68, FROM R68 TURN RIGHT INTO R621, FOLLOW R621 TO HATTINGSPRUIT, FROM HATTINGSPRUIT FOLLOW R621 TO DANNHAUSER, FROM DANNHAUSER FOLLOW R621 TO N11 TURN RIGHT ONTO N11 FOLLOW N11 TO NEWCASTLE, FROM NEWCASTLE TURN LEFT ONTO R34 (MEMEL), FOLLOW R34 TO MEMEL, FOLLOW R34 TO VREDE, FOLLOW R34 TO COMELIA (R103), FOLLOW R103 TO VILLERS, FROM VILLERS TURN RIGHT ONTO N3, FOLLOW N3 TO HEIDELBURG, FOLLOW N3 TO JOHANNESBURG, FROM N3 TURN LEFT ONTO M2, FROM M2 OFF- RAMP ONTO SIEMERT ROAD (M31), FROM SIMERT ROAD (M31) FOLLOW INTO END STREET, FROM END STREET OFF RAMP ONTO ANDÉRSON STREET, FROM ANDÉRSON STREET TO NUGGET STREET, FROM NUGGET STREET TURN LEFT INTO COMMISSIONER STREET (R24), FROM COMMISSIONER STREET TURN RIGHT INTO RISSIK STREET (M9), FROM RISSIK STREET (M9) TURN RIGHT INTO DEVILLERS STREET, FROM DEVILLERS STREET TURN LEFT INTO WANDERERS, FROM WANDERERS TURN LEFT INTO NOORD STREET JOHANNESBURG RAILWAY STATION TAXI RANK.

RETURN. POMEROY TO JOHANNESBURG.

ALTERNATIVE 2 FROM POMEROY TAXI RANK (SHEPSTONE STREET) TURN RIGHT INTO R33 POMEROY, FOLLOW R33 TO HELPMEKAAR, FOLLOW R33 TO WILSON STREET, DUNDEE, FROM WILSON STREET TURN LEFT INTO VICTORIA STREET (R68), FROM VICTORIA STREET TURN RIGHT INTO KARL LANDMAN STREET (R68), FROM KARL LANDMAN STREET FOLLOW R68, FROM R68 TURN RIGHT INTO R621 FOLLOW R621 TO HATTINGSPRUIT, FROM HATTINGSPRUIT FOLLOW R621 TO DANNHAUSER, FROM DANNHAUSER FOLLOW R621 TO N11, TURN RIGHT N11, FOLLOW N11TO NEWCASTLE BYPASS, FROM NEWCASTLE BYPASS FOLLOW N11 TO VOLKSRUS (LAINGSNEK STREET), FROM LAINGSNEK STREET TURN LEFT INTO JOUBERT STREET, FROM JOUBERT STREET TURN RIGHT INTO DAN PIENAAR STREET (R543), FROM DAN PIENAAR STREET TURN RIGHT ONTO R23 FOLLOW R23 TO STANDERTON (BOTHA STREET), FROM BOTHA STREET TURN LEFT INTO LOMBAARD STREET, FROM LOMBAARD STREET TURN LEFT INTO KROG STREET, FROM KROG STREET EXIT STANDERTON ON R23 FOLLOW R23 PAS GREYLINGSTAD, FOLLOW R23 PASS BALFOUR, FOLLOW R23 TO HEILDELBURG, AT HEILDELBURG TURN RIGHT ONTO N3 JOHANNESBURG, FOLLOW N3 TO JOHANNESBURG, FROM N3 TURN LEFT ONTO M2, FROM M2 OFF RAMP ONTO SIEMERT ROAD (M31), FROM SIEMERT ROAD (M31) FOLLOW INTO END STREET

12.2 POMEROY TO TUGELA FERRY.

FROM POMEROY TAXI (SHEPSTONE STREET) TURN LEFT ONTO R33 FOLLOW R33 TO TUGELA FERRY TAXI RANK OFF- LOAD & LOAD AND RETURN

12.3 POMEROY TO DUNDEE

FROM POMEROY TAXI RANK (SHEPSTONE STREET) TURN LEFT ONTO R33 FOLLOW R33 TO HELPMEKAAR, FOLLOW R33 TO WILSON STREET, DUNDEE, FROM WILSON STREET (R68) TURN RIGHT INTO VICTORIA STREET (R68), FROM VICTORIA STREET (R68) TURN LEFT INTO TAXI RANK OFF LOCAL AND LOAD AND RETURN.



LGKZNG06-2017-MAY

REGION: ALL

1) Application Number: APP0088659

Applicant: DK TSHABALALA ID NO. 6001015973086

Association: DURBAN-VERULAM TAXI ASSOCIATION

2) Gazette Number: LGKZNG06-2017-MAY

4) Applicant Address:
A10 BRIDGE DRIVE
NEW HOMES, VERULAM
DURBAN, KWA ZULU NATAL

KWA-ZULU NATAL 4340

5) Existing Licence Holder: NOT APPLICABLE ID NO. NOT APPLICABLE

6) Existing Licence Holder Address: NOT APPLICABLE

7) Type of application: NEW OPERATING LICENCE

8) Operating Licence Number: LKNKZN0143637

9) Vehicle Type: MINIBUS

10) 1 X 18 (SEATED) + 0 (STANDING)

11) Region: GREATER NORTH

12.1 APPROVED ROUTES

DURBAN - VERULAM TAXI ASSOICATION

ROUTE 1

Durban to Stanger

A. From ranks 55 in Brook Street, right into Russell Street, right into Alice Street becoming Old Fort Road, left into Stanger Street becoming Northern Freeway M4 proceeding to Leo Boyd Highway, becoming P398, left P445, right N2, R74, left into King George Road, left into Balcom Street into Stanger Taxi Rank, and return along the same route in reverse.

B. Alternative

From rank 55 in Brook Street, right into Russell Street, left into Leopold Street becoming Canongate Road, right to join N3 to Spaghetti Junction, take N2 North, left on R74 proceed same as in 1A to Balcom Street Taxi Rank, Stanger and return as follows:

From taxi rank in Balcom Street (Stanger) right into R74, on ramp N2 South, left N3, left Old Dutch Road, becoming Alice Street, right into Grey Street, right into Prince Edward Street, left into Brook Street taxi rank 55.

12.2 ROUTE 2

A. Durban to Stanger Or Verulam (via Tongaat)

From taxi rank 55 in Brook Street, right into Russell Street, right into Alice Street becoming Old Fort Road, left into Stanger Street becoming M4, left on M43 / Watson Highway, left into R102, right into Market Lane into Tongaat Taxi Rank and return to R102 and proceed to Stanger or Verulam Taxi Rank and return to Durban as per Route 1 lor 3.

12.3

ROUTE 3

A. Durban to Verulam

From Rank 62 in Prince Edward Street, along Prince Edward Street, left into Field Street, right into Old Fort Road, left into M4, left off ramp on M41 proceed to R102, right into Wick Street, left into Ireland Street Taxi Rank and return along the same route as per C below.

B. Alternative

Same route as set out in 3A, along M4, left on M27 / Umdloti Link Road, proceed to Ireland Street taxi Rank and return along the same route in reverse.

C. Return Route: Verulam to Durban

From taxi rank in Ireland Street, along Ireland Street, right into Wick Street, left into R102 becoming M41, right into M4 Stanger Street, Prince Alfred Street right into Ordnance Road, becoming Leopold Street, left into Grey Street, right into Prince Edward Street into Taxi Rank 62.



LGKZNG06-2017-MAY

REGION: ALL

1) Application Number: APP0088660

3) Applicant: BPW MDLALOSE ID NO. 6106205760084

Association: ESHOWE & DISTRICT TAXI OWNERS ASS.

4) Applicant Address:

PO BOX 38309 ESHOWE KWAZULU-NATA

3815

2)

5) Existing Licence Holder: NOT APPLICABLE

ID NO. NOT APPLICABLE

6) Existing Licence Holder Address:

NOT APPLICABLE

7) Type of application: NEW OPERATING LICENCE

8) Operating Licence Number: LKNKZN0121680

Gazette Number: LGKZNG06-2017-MAY

9) Vehicle Type: MINIBUS TAXI

10) 1 X 9-16 (SEATED) + 0 (STANDING)

11) Region: UTHUNGULU

12.1 ROUTE 1

ESHOWE TO DURBAN

From Eshowe Taxi Rank (No.47) Main Road turn right to John Roass Highway to R66, turn right pass Gingindlovu to Dokodweni Plaza, N2 Freeway straight to Mvoti Plaza proceed

Here we use two ways (drop passengers)

First Way: turn left to Ballito M17 to M4

Second Way: proceed N2 to Tongaat Plaza pass and turn left to M80, pass Gateway to M4

Two ways come together to M4 pass Virginia Airport proceed along M4.

Turn right to Argyle Road to Mngeni Road turn left drop passengers to Durban Station

Proceed Mngeni Road, turn right to Leopard Street drop passengers all the way to Berea Station and turn back to Alice Street to Mngeni Road to Durban Long Distance Taxi Rank (no. 35) pick passengers

Return use same as per forward journey

12.2 ROUTE 2.

ESHOWE TO JOHANNESBURG

From Eshowe Taxi Rank (no.47) turn left to Osborn Road turn right to Kangela Street, turn left join R66, pass Nkwaleni proceed R66, proceed R66 to Ndundulu Mountain pass Melmoth, turn R34 to Vryheid drop passengers, proceed pass Utrecht set down passengers in Newcastle go straight to (T-junction) turn right to N11, Volksrust turn left to R543, Standerton proceed, Turn right to R23 Hidlerburg pass Greylenstand and Balfour turn right to N3 Freeway, proceed and turn right Rissik Street, turn right Develous, proceed to Sizwe Taxi Rank, return along the same route

Set down and pick -up passengers

12.3 ROUTE 3.

ESHOWE TO EMPANGENI

Eshowe Taxi Rank (no.47), turn left Osborn Road, turn right to Kangela Street, turn left join R66, cross Umlalazi Bridge, proceed R66, turn rightto P230, turn right to P230 TO Nqoleni to Mhlathuze Bridge join R34 OR R66, pass Nkwaleni, turn right to R34 proceed, drop all the way to Empangeni Town Main Road, turn left to Biyela Road, turn right to Byrne Street, turn right O.K. Rank, drop passengers pick some passengers, turn back to Byrne Street, to Biyela Road to Empangeni Taxi Rank (A.Rank), return use same as per forward journey, drop passengers all along the way R34 to R66 to Eshowe



LGKZNG06-2017-MAY

REGION: ALL

12.4 ROUTE 4.

ESHOWE TO GINGINDLOVU

From Eshowe Taxi Rank (No.47) Main Road, turn right to John Ross Highway to R66, pick and drop passengers all the way to Gingindlovu Taxi Rank, return use the same as per forward journey, drop passengers all the way to Eshowe

12.5 ROUTE 5.

ESHOWE TO MANDINI

From Eshowe Taxi Rank (No.47) Main Road, turn right to John Roass Highway to R66, turn right pass Gingindlovu, turn right R102, turn right P224, pass Amatikulu Mill, pass Inyoni, pass Isithebe Industrial Area, enter Sundumbili Township tun right to Sundumbili Taxi Rank, return use the same as per forward journey pick and drop passengers all the way to Eshowe

12.6 ROUTE 7.1

ESHOWE TO NKANDLA

From Eshowe Taxi Rank (no.47),turn left to Osborn Road,turn right to Kangela Street,turn left join R66,pass Nkwaleni proceed R66,pass melmoth Town and turn right to R68,straight to Nkandla taxi Rank (pick up passengers),return use same as forward journey.

72

ESHOWE TO NKANDLA (2)

From Eshowe Taxi Rank (no.47) to Main Road to Osborn Road, turn left to Kangela Street, to P50-1 pass Ntumeni proceed P50-1 proceed to Nkandla Taxi Rank, pick passengers, return using the same route as forward journey

12.7 ROUTE 8.

ESHOWE TO NONGOMA

From Eshowe Taxi Rank (no.47), turn left to Osborne Road, turn right to Kangela Street, turn left join R66, pass Nkwaleni proceed R66, proceed R66 to Ndundulu Mountain, pass Melmoth, proceed R66, turn right to Ulundi drop some passengers, go back to R66, proceed to Nongoma Taxi Rank, return from Nongoma Taxi Rank to R66, drop passengers all the way R66 to Eshowe.

12.8 ROUTE 9.

ESHOWE TO STANGER

From Eshowe Taxi Rank (no.47) Main Road, turn right to John Ross Highway to R66, turn right pass Gingindlovu, turn right R102, proceed to New Guelderland to Stanger, turn right to R74, turn left to King Shaka Road, turn right to KwaDukuza Taxi Rank, pick up passengers, return use the same as per forward journey, drop passengers all the way to Eshowe

12.9 ROUTE 10.

ESHOWE TO MBONGOLWANE

From Eshowe Taxi Rank (no.47) to Main Road, turn left to Osborn Road, turn right to Kangela Street to P50-1 Ntumeni, turn left to P218, proceed to Mbongolwane Hospital and Mbongolwane Police Station, return using the same route as per forward journey and drop passengers



LGKZNG06-2017-MAY

REGION: ALL

| 12.10 | ROUTE 11. | ESHOWE TO ZIQWAQWENI

From Eshowe Taxi Rank (no.47) to Main Road to Osborn Road, turn right to Kangela Street, join R66, turn left, cross Umlalazi Bridge and turn left to Iziqwaqweni Area, return using the same as per forward journey, drop passengers all the way to Eshowe

12.11 ROUTE 12. ESHOWE TO LINDELA

From Eshowe Taxi Rank (no.47) to Main Road to Osborn Road, turn left to Kangela Street, to P50-1 pass Ntumeni proceed P50-1 Nkandla way, turn left to P15 Lindela Area, return using the same route as per forward journey, drop passengers all the way to Eshowe



LGKZNG06-2017-MAY

REGION: ALL

1) Application Number: APP0088662

Applicant: MS NDOVELA ID NO. 7501235642089

Association: ZAMUKUTHULA TAXI ASSOCIATION

2) Gazette Number: LGKZNG06-2017-MAY

4) Applicant Address: P.O BOX1775 PORT SHEPSTONE

4242

5) Existing Licence Holder: NOT APPLICABLE

ID NO. NOT APPLICABLE

6) Existing Licence Holder Address:

NOT APPLICABLE

7) Type of application: NEW OPERATING LICENCE

8) Operating Licence Number: NOTAVAILABLE

9) Vehicle Type: MINIBUS

10) 1 X 15 (SEATED) + 0 (STANDING)

11) Region: UGU-OGWINI

12.1 KZNT1.ASSISI TAXI RANK TO PORT SHEPSTONE TAXI RANK.

FROM ASSISI TAXI RANK, TURN LEFT ONTO ST FAITHS ROAD PROCEED ALONG ST FAITHS ROAD TOWARDS PORT SHEPSTONE, TURN RIGHT ONTO BOSTON DRIFT ROAD CROSS UMZIMKHULU RIVER, TURN LEFT TO KOIN UMZIMKHULU SUGAR MILL ROAD TOWARDS PORT SHEPSTONE TAXI AN BACK.STOPPING POINTS:FROM ASSISI TAXI RANK MGOLOMI TURN LEFT ONTO ST FAITHS ROAD, PICKING UP AND DROPPING OF PASSENGERS IN THE FOLLOWING AREAS: ASSISI, MANGQUZUKA SCHOOL, KWAMAVUNGUZA, CHIEF ROAD, MPAKAMENI, KWA MCHUNU, VUSHABA, GREENSIDE ESILENGENI, MPONGWANE ZULU, STINI, SHESHISA, MAKHOWENI, TURN LEFT MASIDAWANE, LOUISIANA, THANELA, EBRIDGINI, ESIBHANANENI, EZIMBALINI, PORT SHEPSTONE, AN BACK.ALTERNATIVE: ASSISI TAXI RANK TO PORT SHEPSTONE VIA MARBURGFROM ASSISI TAXI RANK, TURN LEFT ONTO ST FAITHS ROAD PROCEED ALONG WITH ST FAITHS ROAD TOWARDS PORT SHEPSTONE, TUN RIGHT ONTO BOSTON DRIFT ACROSS UMZIMKHULU RIVER TURN RIGHT TO JOIN UMZIMKHULU SUGAR MILL ROAD TOWARDS MARBURG, TURN LEFT ONTO N2 MAIN HARING ROAD, PROCEED TOWARDS PORT SHEPSTONE, TURN LEFT PASS BYTE GARAGE, TAJ HOTEL, TURN LEFT ONTO PORT SHEPSTONE TAXI RANK AND BACK.STOPPING POINTS:FROM ASSISI TAXI RANK MGOLOMI TURN LEFT ONTO ST FAITHS ROAD, PICKING UP AND DROPPING OF PASSENGERS IN THE FOLLOWING AREAS: ASSISI, MANGQUZUKA SCHOOL, KWAMAVUNGUZA, CHIEF ROAD, MPAKAMENI, KWA MCHUNU, VUSHABA, GREENSIDE ESILENGENI, MPONGWANE ZULU, STINI, SHESHISA, MAKHOWENI, TURN LEFT MASIDAWANE, LOUISIANA, THANELA, EBRIDGINI, EMSHININI, EMTHINI, PROTEA PARK, MARBURG (TAXI RANK), BYTE GARAGE, MBANGO VALLEY, TAJ HOTEL, PORT SHEPSTONE TAXI RANK AND BACK.



LGKZNG06-2017-MAY

REGION: ALL

1) Application Number: APP0088666

3) Applicant: UF YACOOB ID NO. 7705020256084 Association: NOT AVAILABLE 2) Gazette Number: LGKZNG06-2017-MAY

4) Applicant Address: 145 CHERRY ROAD CLAIRWOOD DURBAN 4052

5) Existing Licence Holder: NOT APPLICABLE

ID NO. NOT APPLICABLE

6) Existing Licence Holder Address: NOT APPLICABLE

7) Type of application: NEW OPERATING LICENCE

8) Operating Licence Number: NOTAVAILABLE

9) Vehicle Type: OTHER 10) 1 X 0 (SEATED)

11) Region: DURBAN CENTRAL

FROM 145 CHERRY ROAD TURN RIGHT ONTO PERSHARD ROAD CLAIRWOOD PICK MRS T.YACOOB AND MR HR YACOOB AT INTERSECTION OF 6 LOCHART ROAD AND PERSHAD ROAD, FROM PERSHAD ROAD TURN LEFT ONTO FLOWER ROAD, CLAIRWOOD, PICK MR. E. DILDAR FROM 252 FLOWER ROAD ONTO SOLOMON MAHLANGU ROAD (EX EDWIN SWALES DRIVE), AT ROBOT OF THIS INTERSECTTON TURN RIGHT ONTO SOLOMON MAHLANGU DRTVE (M7) TURN RIGHT AT END ON SOLOMON MAHLANGU (M7) AT INTERSECTTON OF BLUFF ROAD, ONT DOON ROAD, TURN RIGHT ONTO WADE ROAD OFF DOON ROAD. ONTO TARA ROAD, PICK UP MS. O WATSON AT CORNER OF TARA AND BOSHOFF ROAD, FROM TARA ROAD TURN ONTO QUALITY STREET, TURN INTO M4 OFF RAMP FROM QUALITY STREET, FROM M4 JOIN THE R102, FROM R102 TURN RIGHT INTO SABJEE ROAD PAST RANA ROAD, TURN LEFT ONTO WANDA CELE ROAD (ISIPINGO OLD MAIN ROAD) FIRST TURN RIGHT INTO MAHES ROAD TO JEENAS CASH AND CARRY. DROP OFF MS O WATSON, MR HR YACOOB AND MRS T YACOOB, FROM MAHES ROAD BACK ONTO WANDA CELE ROAD AND TURN RIGHT, TURN RIGHT ONTO LOTUS DRIVE, LOTUS PARK, TURN RIGHT ONTO EGRET CRESCENT OFF LOTUS DRIVE TO DROP MR E DILDAR. PICK UP (VISE VERSA)



LGKZNG06-2017-MAY

REGION: ALL

1) Application Number: APP0088668

3) Applicant: RT NGCOBO ID NO. 6611090524081

Association: DAMBUZA TAXI ASSOCIATION

5) Existing Licence Holder: Z NGCOBO

ID NO. 2307145142086

2) Gazette Number: LGKZNG06-2017-MAY

4) Applicant Address: P O BOX 409 EDENDALE KWAZULU NATAL

3217

6) Existing Licence Holder Address:

PO BOX 409 EDENDALE, PMBURG KWA ZULU NATAL KWA-ZULU NATAL

3200

7) Type of application: DECEASED TRANSFER AND NEW 8)

OPERATING LICENCE

9) Vehicle Type: MINIBUS

10) 1 X 15 (SEATED) + 0 (STANDING)

Operating Licence Number: LKNKZN0110377

11) Region: UMGUNGUNDLOVU



LGKZNG06-2017-MAY

REGION: ALL

12.1 1.DAMBUZA

INBOUND

From (Origin): Dambuza – Jobe Butchery (KPE0016)

To (Destination): Professor Nyembezi (Symons Centre) Taxi Terminal (KPC0093)

ROUTE: Dambuza, Machibini, MR7, Moses Mabhida (Edendale), Langalibalele(Longmarket), Boshoff.

OUTBOUND:

From (Origin): Professor Nymbezi (Symons Centre) Taxi Terminal (KPC0093)

To (Destination): Dambuza – Jobe Butchery (KPE0016)

ROUTE: Pietermaritzburg, Pine, Moses Mabhida (Edendale), MR7, Machibisa, Dambuza.

ALTERNATE ROUTINGS:

INBOUND:

A.Dambuza, Machibini, MR7, Moses Mabhida (Edendale), Langalibalele (Longamarket), Retief, Church

B.Dambuza, Machibisa, MR7, Moses Mabhida (Edendale), Langalibalele(Longmarket), Retief, Pietermaritz, Garfield, Church

C.Dambuza, Machibisa, MR7, Moses Mabhida, (Edendale), Langalibalele(Longmarket), Pietermaritz, Symons, Church, Boshoff.

OUTBOUND:

A.Pietermaritz, West Street Bus/Taxi Station, West Jabu Ndlovu (Loop), Moses Mabhida (Edendale), MR7, Machibisa, Dambuza.

B.Pietermaritz, West Street Bus/Taxi Station, West, Burger, Mosese Mabhida (Edendale), MR7, Machibisa, Dambuza.

C.Pietermaritz, West Street Bus/Taxi Station, West, Prince Alfred, Campsdrift, Moses Mabhida (Edendale), MR7, Machibisa, Dambuza.

RESTRICTIONS

The off- loading of passengers along MR7 only permitted between the Caluza Road and Machibisa Road intersection (Inbound Route and Outbound Route). On this section of the route the loading of passengers is not permitted.



LGKZNG06-2017-MAY

REGION: ALL

12.2 2. MACHIBISA

INBOUND

From (origin): Dambuza_Joe Butchery (KPE0016)

To (Destination): Professor Nyembezi (Symons Centre) Taxi Terminal (KPC0093)

ROLITE

Dambuza, machibisa, Nantshi, Unnmaed Road, HH6,HH5, V771, Machibisa, Hadebe, Left Mount Patridge, Right Pata, Machabisa, Mr7, Moses Mabhida (Edendale), Langalibalele (Longmarket), Boshoff

OUTBOUND

From (origin): Professor Nyembezi (Symons Centre) Taxi Terminal (KPC0093) To (Destination): Dambuza-Jobe Butchey (KPE0016)

ROUTE:

Pitermaritz, Pine, Moses, Mabhida, (Edendale) MR7, Machibisa, Nantshi, Unnamed Road, HH6, HH5, V771, Machibisa, Hadebe, Left Mount Patridge, Right Pata, Machibisa, Dambuza.

ALTERNATE ROUTINGS:

INBOUND:

A Dambuza, Machibisa, Nantshi, Unnmaed Road, HH6, HH5, V771, Machibisa. Hadebe, Left Mount Patridge, Right Pata, Machibisa, MR7, Moses Mabhida (Edendale), (Longmarket), Rietief, Church.

B Dambuza, machibisa, Nantshi, Unnmaed Road, HH6, HH5, V771, Machibisa, Hadebe, Left Mount Patridge, Right Pata, Machibisa, MR7, Moses Mabhida (Edendale), Langalibalele (Longamarket), Retief, Pietermaritz, Symons, Church, Boshoff.

C Dambuza, machibisa, Natshi, Unnamed Road Patridge, Right Pata, machibisa, MR7, Moses Mabhida (Edendale), Langalibalele (Longmarket), Retief, Pietermaritz, Stmons, Church, Boshoff.

OUTBOUND:

A Pitermaritz, West Street Bus /Taxi Station, West, Jabu Ndlovu (Loop), Moses Mabhida (Edendale), MR7, Machibisa, Nansthi, Unnamed Road, HH6, HH5, V771, machibisa, Hadebe, Left Mount Patridge, Right Pata, machibisa, Dambuza.

B Pitermaritz, West Street Bus/Taxi Station, Wet,Burger, Moses Mabhida (Edendale), Mr7, Machibisa, nantshi, Unnamed Road, HH6, HH5, V771, Machibisa, Hadebe, left Mount Patridge, Right Pata, Machibisa, Dambuza.

C Pitermaritz, West Street Bus/Taxi Station, Wet, Prince Alfred, Campsdrift, Moses Mabhida (Edendale), Mr7, Machibisa, Nantshi, Unnamed Road, HH6, HH5, V771, Machibisa, Hadebe, Left Mount Patridge, Right Pata, machibisa, Dambuza.

RESCRICTIONS

The off-loading of passengers along Mr7 only permitted between the Caluza Road and machibisa Road intersections (Inbound Route and Outbound Route). On this section of the route the loading of passengers is not permitted.



LGKZNG06-2017-MAY

REGION: ALL

12.3 3. NTABENI

INBOUND:

From (Origin): Dambuza-Jobe Butchery KPE001

To (Destination): Professor Nyembezi (Symons Centre) Taxi Terminal (KPC0093)

ROUTE

Dambuza, Unnamed Road, H1, HH2, Machibisa, MR7, Moses Mabhida (Edendale), Langalibalele (Longamarket), Boshoff.

OUTBOUND:

From (Origin): Professor Nyembezi (Symons Centre) Taxi Terminal (KPC0093) To (Destinatio): Dambuza-Jobe Butchery (KPE0016)

ROUTE:

Pitermartz, Pine, Moses Mabhida (Edendale), Mr7, Machibisa, HH2 H1, Unnamed Road, Dambuza.

ALTERNATE ROUTING

INBOUND:

A Dambuza, Unnamed Road, H1, HH2, Machibisa, MR7, Moses Mabhida (Edendale), Langalibalele (Longmarket), Retief, Church

- B Dambuza, Unnamed Road, H1, HH2, machibisa, Mr7, Moses Mabhida (Edendale), Langalibalele (Longmarket), Retief, Pietermaritz, Bourke, Church
- C Dambuza, Unnamed Road, H1, HH2, Machibisa, MR7, Moses Mabhida (Edendale), Langalibalele (Longmarket), Retief, Church, Pietermartz, Symons, Church, Boshoff

OUTBOUND

A Pietermaritz, west Street Bus/Taxi Station, West, Jabu Ndlovu (Loop), Moses Mabhida (Edendale), MR7, Machibisa, HH2, H1, Unnamed Road, Dambuza

B Pietermaritz, West Street Bus/Taxi Station, West, Burger, Moses Mabhida (Edendale), MR7, Machibisa, HH2, H1, Unnamed Road, Dambuza.

C Pietermartz, Wet Street Bus/Taxi Station, West, Prince Alfred, Campsdrift, Moses Mabhida (Edendale), MR7, Machibisa, HH2, H1, Unnamed Road, Dambuza.

RESTRICTIONS

The off-loading of passengers along MR7 only permitted between the Caluza Road and Machibisa Road intersections (Inbounding Route and Outbound Route). On this section of the route the loading of passengers is not permitted.



LGKZNG06-2017-MAY

REGION: ALL

12.4 4. ESITEBISINI

From (Origin): Dambuza-Jobe Butchery (KPE0016)
To (Destination): Professor Nyembezi (Symons Centre) Taxi Terminal (KPC0093)

INBOUND:

ROUTE:

Dambuza, Sitebhisini, MR7, Mabhida (Edendale), Langalibalele (Longmarket), Boshoff

OUTBOUND:

From (Origin); Professor Nyembezi (Symons Centre) Taxi Terminal (KPC0093) To (Destination): Dambuza-Jobe Butchery (KPE0016)

ROUTE:

Pietermaritz, Pine, Moses Mabhida (Edendale), Mr7, Sitebhisini, Dambuza.

ALTERNATE ROUTING

INBOUND:

A Dambuza, Sitebhisini, MR7, Moses Mabhida (Edendale), Langalibalele (Longamarket), Retief Church.

B Dambuza, Sitebhisini, Mr7, Moses Mabhida (Edendale), Langalibalele (Longmarket), Retief, Pietermaritz

C Dambuza, Sitebhisini,MR7, Moses Mabhida (Edendale), Langalibalele (Longmarket), Retief Pietermaritz, Symons, Church, Boshoff.

OUTBOUND

A Pietermartz, West Street Bus?Taxi Station, West, Jabu Ndlovu (Loop). Moses Mabhida (Edendale), MR7, Sitebhisini, Dambuza.

B Pietermaritz, West Street Bus/Taxi Station, Wet, Burger, Moses Mabhida (Edendale),MR7, Sitebhisini, Dambuza.

C Pietermaritz, West Street Bus/Taxi Station, West, Prince Alfred, Campsdrift, Moses Mabhida (Edendale), MR7, Sitebhisini, Dambuza.

RESTRICTIONS

The off-loading of passengers along MR7 only permitted between the Caluza Road and Machibisa road intersections (Inbound Route and Outbound Route). On this section of the route the loading of passengers is not permitted.



LGKZNG06-2017-MAY

REGION: ALL

1) Application Number: APP0088670

Applicant: MKHIZE CS ID NO. 6805095394082

Association: TSHELIMNYAMA MARRIANHILL TAXI ASS.

5) Existing Licence Holder: NOT APPLICABLE

ID NO. NOT APPLICABLE

2) Gazette Number: LGKZNG06-2017-MAY

Operating Licence Number: LKNKZN0124984

4) Applicant Address: 14 PARK RIDGE AVENUE PINETOWN 3610

6) Existing Licence Holder Address:

NOT APPLICABLE

7) Type of application: NEW OPERATING LICENCE

9) Vehicle Type: MINIBUS TAXI 10) 1 X 9-16 (SEATED) + 0 (STANDING)

11) Region: DURBAN WEST

12.1

APPROVED ROUTES

TSHELIMNYAMA TAXI ASSOCIATION

ROUTE 1

1. FROM TSHELIMNYAMA TO PINETOWN, VIA EMMAUS "MAWOSI":

1.1 Forward Route:

From Tshelimnyama Taxi Rank turn left into Abbot Francis Road, then left into Richmond Road (M1). Drive along and then turn left into Alexander Road and left into Albert Road. Right turn into Westmead Road and left into Emmaus Road. Drive along the residential area at Emmaus to a designated pick-up point/ drop-off point and proceed along Emmaus Road, turn right into Westmead Road, then left into Richmond Road becoming Old Main Road (M31). Turn right into Anderson Street and proceed to Anderson Taxi Rank in Pinetown.

8)

1.2 Return Route back to the starting point at Tshelimnyama:

From Anderson Taxi Rank turn left into Anderson Street and left into Old Main Road (M31) becoming Richmond Road, drive backwards to all drop-off points using the forward route in reverse.

12.2 ROUTE 2

2. FROM TSHELIMNYAMA TO WESTMEAD:

From Tshelimnyama Taxi Rank drive along as stated in route 1 above. Along Richmond Road M1 turn left into Swanfield Road, left again into Aubrey Road. Left into Gillits Road and then left into Westmead Taxi Stop and return along Gillits Road, turn right into Swanfield Road and right again into Richmond Road (M1). Drive backwards to the starting point using the forward route in reverse.

12.3 ROUTE 3

3. FROM TSHELIMNYAMA TO DURBAN, RANK NO. 107:

Using the same route in 1 above turn left into Abbot Francis Road then left again into Richmond Road (M1), right turn into an on ramp to N3 Freeway towards Durban, drive along N3 and turn left into Berea Road North, right into Botanic Gardens, left into Berea Road and turn left into Lancers Road then right into Wills Road and left into Warwick Avenue and park in Rank No. 107.

3.1 Return Route:

From Rank 107 along Warwick Avenue and turn left into Cannongate Road, right joining an on ramp into N3 Freeway. Proceed along and turn left on an off ramp into Richmond Road (M1) and drive back to the starting point using the same forward route in reverse.



LGKZNG06-2017-MAY

REGION: ALL

12.4

CONDITIONS:

- 1. NB. ALL PASSENGERS WILL BE PICKED UP AND DROPPED OF IN AREAS DESIGNATED BY ETHEKWINI MUNICIPALITY FOR SUCH PURPOSES.
- 2. NO PICK UP OF PASSENGERS WILL BE EFFECTED IN AREAS WHICH DO NOT FALL UNDER THE JURISDICTION OF THE ASSOCIATION SAVE PASSENGERS WHO ARE BEING CONVEYED DIRECTLY TO THE STARTING POINT.
- 3). PASSENGERS MAY BE PICK UP AND SET DOWN ONLY AT DESIGANTED TAXI RANK OR TAXI STOPS, WHICH SHALL EXCLUDE BUS STOPS.
- 4). ENTRY OR RANKING ON PRIVATE PROPERTY IS NOT PERMITTED WITHOUT THE WRITTEN PERMISSION OF THE LANDLORD. A COPY OF WHICH MUST BE SUPPLIED TO THE BOARD.
- 5). WITHOUT HAVING ENTERED INTO AN AGREEMENT WITH OTHER OPERATORS ON A COMMON ROUTE, AS CONTEMPLATED BY SECTION 88(2) (B) OF ACT 22 OF 2000, THE PICKING UP OR SETTING OF PASSENGERS ON SUCH ROUTE IS NOT PERMITTED. A COPY OF SUCH AGREMNET MUST BE SUPPLIED TO THE BOARD.
- 6). AT RANKS, WHETHER ON-STREET OR OFF-STREET, ONLY THE TAXIS THAT CAN BE ACCOMODATED IN THE DEMARCATED AREA MAY OCCUPY THE RANK. EXCESS VEHICLES MUST HOLD ELSEWHERE.
- 7. RANK PERMITS OR LETTERS OF AUTHORITY MUST BE PRODUCED IN RESPECT OF ALL RANKS IN MUNICIPAL AREAS, IN PARTICULAR MAJOR TOWNS AND CITIES AND IN PARTICULAR INTER-PROVINCIAL DESTINATIONS.
- 8. THE ALLOCATION OF ANY ROUTE OR PORTION OF A ROUTE IS SUBJECT TO THE CONDITION THAT IT HAS BEEN APPROVED AND ALLOCATED IN GOOD FAITH AND THAT SUCH ROUTE WILL BE INVALID SHOULD IT TRANSPIRE THAT THE ROUTE OR PORTION THEREOF WILL, OR HAS CAUSED CONFLICT DUE TO IT HAVING BEEN APPROVED BASED ON INCORRECT OR FALSE INFORMATION SUPPLIED TO THE BOARD OR AS A RESULT OF AN ERROR. IN SUCH INSTANCE THE OPERATING LICENCE MUST BE RETURNED TO THE BOARD FOR CORRECTION.
- 9. THE VEHICLE MUST BE COVERED BY MOTOR VEHICLE INSURANCE AS WELL AS PERSONAL LIABILITY INSURANCE



LGKZNG06-2017-MAY

REGION: ALL

Application Number: APP0088676

Applicant: MZWAKE NGUBANE ID NO. 4002205336086

Association: FREDVILLE TAXI OWNERS ASSOCIATION

5) Existing Licence Holder: NOT APPLICABLE

ID NO. NOT APPLICABLE

Gazette Number: LGKZNG06-2017-MAY 2)

4) **Applicant Address:** P O BOX 154 **INCHANGA PINETOWN** 3670

Existing Licence Holder Address: 6)

NOT APPLICABLE

Type of application: NEW OPERATING LICENCE 8) Operating Licence Number: LKNKZN0117958

9) Vehicle Type: MINIBUS

10) 1 X 15 (SEATED) + 0 (STANDING)

11) Region: DURBAN WEST

12.1

CONDITIONS:

- 1. PASSENGERS MAY BE PICKED UP AND/OR SET DOWN ONLY AT DESIGNATED TAXI RANK OR TAXI STOP, WHICH SHALL EXCLUDE BUS STOPS.
- 2. ON THE IN BOUND TRIP TO DURBAN. PINETOWN AND PIETERMARITZBURG NO PASSENGERS MAY BE PICKED UP EN ROUTE FROM ENTERINGTHE N3 OR M13, UNTIL REACHING THE DESTINATION TAXI RANK.
- 3. ON THE RETURN TRIP TO FREDVILLE, NO PASSENGERS MAY BE SET DOWN UNTIL LEAVING THE N3 OR M13
- 4. ENTRY OR RANKING ON PRIVATE PROPERTY IS NOT PERMITTED WITHOUT WRITTEN PERMISSION OF THE LANDLORD, A COPY OF WHICH MUST BE SUPPLIED TO THE BOARD.
- 5. WITHOUT HAVING ENTERED INTO AN AGREEMENT WITH OTHER OPERATORS ON A COMMON ROUTE, AS CONTEMPLATED BY SECTION 88(2)(B) OF ACT 22 OF 2000, THE PICKING UP OR SETTING DOWN OF PASSENGERS ON SUCH ROUTE IS NOT PERMITTED. A COPY OF SUCH AGREEMENT MUST BE SUPPLIED TO THE BOARD.
- 6. AT RANKS, WHETHER ON STREET OR OFF STREET, ONLY THE TAXIS THAT CAN BE ACCOMODATED IN THE DEMARCATED AREA MAY OCCUPY THE RANK, EXCESS VEHICLES MUST HOLD ELSEWHERE AT DESIGNATED HOLDING AREAS.
- 7. RANK PERMITS OR LETTERS OF AUTHORITY MUST BE PRODUCED IN RESPECT OF ALL RANKS IN MUNICIPAL AREAS, IN PARTICULAR MAJOR TOWNS AND CITIES SUCH AS PINETOWN, PIETERMARITZBURG AND DURBAN.
- 8. THE ALLOCATION OF ANY ROUTE OR PORTION OF A ROUTE IS SUBJECT TO THE CONDITION THAT IT HAS BEEN APPROVED AND ALLOCATED IN GOOD FAITH AND THAT SUCH ROUTE WILL BE INVALID SHOULD IT TRANSPIRE THAT THE ROUTE OR PORTION THEREOF WILL, OR HAS CAUSED CONFLICT DUE TO IT HAVING BEEN APPROVED BASED ON INCORRECT OR FALSE INFORMATION SUPPLIED TO THE BOARD OR AS A RESULT OF AN ERROR. IN SUCH INSTANCE THE OPERATING LICENCE MUST BE RETURNED TO THE BOARD FOR CORRECTION.
- 9. PICKING UP OR SETTING DOWN OF PASSENGERS ON THE N3 AND / OR NEAR THE PAVILLION SHOPPING CENTRE IS SPECIFICALLY FORBIDDEN.
- 10. THE VEHICLE MUST BE COVERED BY MOTOR VEHICLE INSURANCE AS WELL AS PERSONAL LIABILITY INSURANCE



LGKZNG06-2017-MAY

REGION: ALL

12.2 APPROVED ROUTES

FREDVILLE TAXI ASSOCIATION

ROUTE 1

1. FREDVILLE INCHANGA TO CATO RIDGE ABATTOIR

From Fredville Taxi Rank turn right into P1-3/R103 turn right into P423/ Eddie Hagan Drive toward Cato Ridge Abattoir and rank at the Abattoir, return along the same route to Fredville in reverse.

12.3

ROUTE 2

1. FREDVILLE INCHANGA TO PIETERMARITZBURG

From Fredville Taxi Rank, turn right into P1-3 / R103 pass Radnor Caltex Filling Station, Cato Ridge dropping passengers, right into N3, right into P418, right into P1-3, turn around at Camperdown Magistrate Court proceed along P1, rejoin N3 at Umlaas Road towards Pietermaritzburg. From the N3 turn left into Old Greytown Road/ Church Street, right into East Street, left into Pietermaritz Street, right into Pine Street, right into Berg Street and proceed to the Taxi Rank at corner of Berg and Retief Street and return into and along Berg Street, right into East Street, left into Old Greytown Road, right into on – ramp into and along the N3 towards Camperdown and follow the forward route in reverse to Fredville.

12.4

ROUTF 3

3. FREDVILLE INCHANGA TO HAMMARSDALE

From Fredville Taxi Rank, turn right into P1-3, turn left into P245, turn right into P385, proceed along P385 towards Hammarsdale, turn left into Kelly Road and rank Outside Bee Gee and return along the same route to Fredville in reverse.

12.5

ROUTE 4

4. FREDVILLE INCHANGA TO HILLCREST

- 4.1.From Fredville Taxi Rank, turn right into P1-3m, left into P245, left into N3, left into M13, Left into Kassier Road dropping passengers, right into Old Main Road (R103) towards Hillcrest, left into Inanda Road (M33), Right into Hillcrest Taxi Rank and return along the same route to Fredville in reverse.
- 4.2 From Fredville Taxi Rank, turn left into P1-3 proceed along P1-3/ R103 towards Hillcrest pass Drummond, Botha's Hill dropping passengers left into Inanda Road, right into Hillcrest Taxi Rank and return along the same route to Fredville in reverse.

12.6 ROUTE 5

5.FREDVILLE INCHANGA TO PINETOWN

From Fredville Taxi Rank, turn right into P1-3, turn left into P245, left into N3, left into M13, pass Emberton Gillits, Maytime Stores, Kloof dropping passengers pass Fields Hill left into Old Main Road, right into Anderson Road into Anderson Road Taxi Rank and return along the same route to Fredville in reverse.

12.7 ROUTE 6

6. FREDVILLE INCHANGA TO DURBAN

From Fredville Taxi Rank, turn right into P1-3, turn left into P 245 left into N3 and proceed along N3 towards Durban, pass Marianhill Toll Plaza, left into Berea Road North, dropping passengers, becoming old Dutch Road, right into Market Road right into Service Road behind English Market, join University Avenue, right into Lancers Road, left into Wills Road and rank at approved ranks for which rank permits have been issued (500/289, 600/609) and return from Wills Road, left into Lancers Road, left into Warwick Avenue, left into Cannongate Road, right to join N3 and drive back as per the forward route in reverse

12.8 CHARTER SERVICE

From Fredville Taxi Association to points within Province of KZN only. No picking up or setting down of passengers en route.



LGKZNG06-2017-MAY

REGION: ALL

1) Application Number: APP0088681

Applicant: LN CHETTY ID NO. 7009060142084

Association: SYDENHAM TAXI OWNERS ASSOCIATION

5) Existing Licence Holder: CM CRAIG

Type of application: NORMAL TRANSFER

ID NO. 6702105114081

2) Gazette Number: LGKZNG06-2017-MAY

4) Applicant Address: FLAT1 SILVERTONE SYDENHAM 4091

Existing Licence Holder Address:

8 MICHEN PLACE SYDENHAM OVERPORT KWA-ZULU NATAL 4091

8) Operating Licence Number:

LGKZN1303000825

10) 1 X 14 (SEATED) + 0 (STANDING)

9) Vehicle Type: MINIBUS11) Region: DURBAN CENTRAL

- DURBAN TO SYDENHAM AND RETURN.FROM APPROVED TAXI RANK 53A ON SOLDIERS WAY, ALONG 12.1 SOLDIERS WAY, RIGHT INTO PINE STREET, RIGHT INTO RUSSEL STREET, LEFT INTO LEOPOLD STREET, INTO MARKET ROAD, RIGHT INTO SMITH STREET, RIGHT INTO WARWICK AVENUE, LEFT INTO CONNONGATE ROAD, INTO WESTERN FREEWAY (N3), WESTBOUND, ALONG N3, LEFT INTO BRICKFIELD ROAD OFF-RAMP, INTO GARTH ROAD, ALONG GARTH ROAD PASSING JESUS DOME CHRISTIAN CENTRE, TURNING RIGHT INTO WATERFALL ROAD, PROCEED STRAIGHT INTO RANDLES ROAD, TURNING RIGHT INTO STANLEY COPLEY DRIVE, TURNING LEFT INTO ALPINE ROAD, PROCEED ALONG ALPINE INTO INTERSITE AVENUE, THEN LEFT INTO ILALA ROAD, INTO SUPPLY ROAD LEFT INTO ELECTRON ROAD, INTO ROYAL PALM, RIGHT INTO INTERSITE AVENUE, INTO ALPINE ROAD PROCEED ALONG ALPINE TURNING RIGHT INTO STANLEY COPLEY DRIVE, TO THE END POINT ON STANLEY COPLEY DRIVE, NEAR KING GEORGE HOSPITAL'S MAIN GATE, FROM THE STARTING POINT ON STANLEY COPLEY DRIVE, OUTSIDE KING GEORGE HOSPITAL, PROCEED STRAIGHT INTO RIPPON ROAD, TURN LEFT INTO ABREY ROAD, INTO SPARKS ROAD, TURNING RIGHT INTO RANDLES ROAD, LEFT ALONG RANDLES ROAD INTO WESTERN FREEWAY (N3), EASTBOUND, ALONG THE N3, INTO OLD DUTCH ROAD INTO ALICE STREET, RIGHT INTO GREY STREET, TURNING LEFT INTO COMMERCIAL ROAD, LEFT INTO FIELD STREET, RIGHT INTO PRINCE EDWARD STREET, RIGHT INTO SOLDIERS WAY AND PROCEED TO THE END POINT ON SOLDIERS WAY, RANK 53A. NB: PASSENGERS TO BE PICKED UP AND DROPPED OFF AT THE TAXI STOPS PROVIDED AND AUTHORISED BY THE MUNICIPALITY. RESTRICTED FROM PICKING UP PASSENGERS ALONG THE INNER CIRCLE ROUTE
- 12.2 FROM DURBAN TO SYDENHAM AND RETURN. FROM APPROVED TAXI RANK 53A ON SOLDIERS WAY ALONG SOLDIERS WAY, RIGHT INTO PINE STREET, RIGHT INTO RUSSEL STREET, LEFT INTO LEOPOLD STREET, INTO MARKET ROAD, RIGHT INTO SMITH STREET, RIGHT INTO WARWICK AVENUE, LEFT INTO CONNONGATE ROAD, INTO WESTERN FREEWAY (N3), WESTBOUND, ALONG N3, LEFT INTO AN OFF-RAMP TO BRICKFIELD ROAD, ALONG BRICKFIELD ROAD INTO ALPINE ROAD, (OUTBOUND JOURNEY: TURN LEFT STANLEY COPLEY DRIVE AND PROCEED TO RANK OUTSIDE KING GEORGE V HOSPITAL, INBOUND JOURNEY: FROM RANK OUTSIDE KING GEORGE V HOSPITAL ALONG STANLEY COPLEY DRIVE, TURN RIGHT INTO BRICKFIELD), TURNING RIGHT INTO RANDLES ROAD, LEFT INTO AN OFF-RAMP TO THE WESTERN FREEWAY (N3), EASTBOUND, ALONG THE N3 INTO OLD DUTCH ROAD INTO ALICE STREET. TURNING RIGHT INTO SOLDIERS WAY AND PROCEED TO THE END POINT ON SOLDIERS WAY, RANK 53A ALTERNATIVELY: PROCEED WITH ALPINE ROAD, TURN LEFT INTO FOXGLOVE PLACE, LEFT INTO MUSCARI ROAD, LEFT INTO NERINA ROAD AND RIGHT INTO STANLEY COPLEY DRIVE TO THE RANK OUTSIDE KING GEORGE V HOSPITAL AND RETURN NB: PASSENGERS TO BE PICKED UP AND DROPPED OFF AT THE TAXI STOPS PROVIDED AND AUTHORISED BY THE MUNICIPALITY. RESTRICTED FROM PICKING UP PASSENGERS ALONG THE INNER CIRCLE ROUTE.



LGKZNG06-2017-MAY

REGION: ALL

12.3 FROM DURBAN TO SYDENHAM AND RETURN.

FROM TAXI RANK 53A ON SOLDIERS WAY, ALONG SOLDIERS WAY, RIGHT INTO PINE STREET, RIGHT INTO RUSSELL STREET, LEFT INTO LEOPOLD STREET, INTO MARKET ROAD, RIGHT INTO SMITH STREET, RIGHT INTO WARWICK AVENUE, LEFT INTO CANONGATE ROAD, INTO THE WESTERN FREEWAY (N3), WESTBOUND, ALONG N3, LEFT INTO AN OFF-RAMP TO BRICKFIELD ROAD, ALONG BRICKFIELD ROAD, INTO ALPINE ROAD, LEFT INTO FOXGLOVE PLACE, TURNING AROUND GOING UP DAHLIA ROAD, TURNING RIGHT INTO MUSCARI ROAD, LEFT INTO NERINA ROAD, LEFT INTO STANLEY COPLEY DRIVE, LEFT INTO LUPIN ROAD AROUND THE TRAFFIC CIRCLE, INTO TULIP ROAD, AROUND THE CIRCLE INTO CROCUS ROAD, INTO DAHLIA ROAD, TURNING RIGHT INTO LARKSPUR ROAD, THEN TURNING LEFT INTO ALPINE ROAD, PROCEED ALONG ALPINE ROAD INTO INTERSITE AVENUE, THEN LEFT INTO ILALA ROAD, INTO SUPPLY ROAD, LEFT INTO ELECTRON ROAD, INTO ROYAL PALM, RIGHT INTO INTERSITE AVENUE, INTO ALPINE ROAD PROCEED INTO BRICKFIELD ROAD, TURNING RIGHT INTO RANDLES ROAD, LEFT INTO AN OFF-RAMP TO THE WESTERN FREEWAY (N3), EASTBOUND, ALONG THE N3, TURNING RIGHT INTO BROAD STREET, THEN LEFT INTO WEST STREET, LEFT INTO ALWAL STREET, LEFT INTO ORDINANCE ROAD, LEFT INTO SOLDIERS WAY AND PROCEED TO THE END POINT ON SOLDIERS WAY, 53A.

NB: PASSENGERS TO BE PICKED UP AND DROPPED OFF AT THE TAXI STOPS PROVIDED AND AUTHORISED BY THE MUNICIPALITY. RESTRICTED FROM PICKING UP PASSENGERS ALONG THE INNER CIRCLE ROUTE.



LGKZNG06-2017-MAY

REGION: ALL

1) Application Number: APP0088682

3) Applicant: LEE-ANNE NORMA CHETTY

ID NO. 7009060142084

Association: SYDENHAM TAXI OWNERS ASSOCIATION

5) Existing Licence Holder: CM CRAIG

Type of application: NORMAL TRANSFER

ID NO. 6702105114081

2) Gazette Number: LGKZNG06-2017-MAY

4) Applicant Address: FLAT1 SILVERTONE SYDENHAM 4091

Existing Licence Holder Address:

8 MICHEN PLACE SYDENHAM OVERPORT KWA-ZULU NATAL 4091

8) Operating Licence Number:

LGKZN1303000824

10) 1 X 14 (SEATED) + 0 (STANDING)

9) Vehicle Type: MINIBUS11) Region: DURBAN CENTRAL

- DURBAN TO SYDENHAM AND RETURN.FROM APPROVED TAXI RANK 53A ON SOLDIERS WAY, ALONG 12.1 SOLDIERS WAY, RIGHT INTO PINE STREET, RIGHT INTO RUSSEL STREET, LEFT INTO LEOPOLD STREET, INTO MARKET ROAD, RIGHT INTO SMITH STREET, RIGHT INTO WARWICK AVENUE, LEFT INTO CONNONGATE ROAD, INTO WESTERN FREEWAY (N3), WESTBOUND, ALONG N3, LEFT INTO BRICKFIELD ROAD OFF-RAMP, INTO GARTH ROAD, ALONG GARTH ROAD PASSING JESUS DOME CHRISTIAN CENTRE, TURNING RIGHT INTO WATERFALL ROAD, PROCEED STRAIGHT INTO RANDLES ROAD, TURNING RIGHT INTO STANLEY COPLEY DRIVE, TURNING LEFT INTO ALPINE ROAD, PROCEED ALONG ALPINE INTO INTERSITE AVENUE, THEN LEFT INTO ILALA ROAD, INTO SUPPLY ROAD LEFT INTO ELECTRON ROAD, INTO ROYAL PALM, RIGHT INTO INTERSITE AVENUE, INTO ALPINE ROAD PROCEED ALONG ALPINE TURNING RIGHT INTO STANLEY COPLEY DRIVE, TO THE END POINT ON STANLEY COPLEY DRIVE, NEAR KING GEORGE HOSPITAL'S MAIN GATE, FROM THE STARTING POINT ON STANLEY COPLEY DRIVE, OUTSIDE KING GEORGE HOSPITAL, PROCEED STRAIGHT INTO RIPPON ROAD, TURN LEFT INTO ABREY ROAD, INTO SPARKS ROAD, TURNING RIGHT INTO RANDLES ROAD, LEFT ALONG RANDLES ROAD INTO WESTERN FREEWAY (N3), EASTBOUND, ALONG THE N3, INTO OLD DUTCH ROAD INTO ALICE STREET, RIGHT INTO GREY STREET, TURNING LEFT INTO COMMERCIAL ROAD, LEFT INTO FIELD STREET, RIGHT INTO PRINCE EDWARD STREET, RIGHT INTO SOLDIERS WAY AND PROCEED TO THE END POINT ON SOLDIERS WAY, RANK 53A. NB: PASSENGERS TO BE PICKED UP AND DROPPED OFF AT THE TAXI STOPS PROVIDED AND AUTHORISED BY THE MUNICIPALITY. RESTRICTED FROM PICKING UP PASSENGERS ALONG THE INNER CIRCLE ROUTE
- 12.2 FROM DURBAN TO SYDENHAM AND RETURN. FROM APPROVED TAXI RANK 53A ON SOLDIERS WAY ALONG SOLDIERS WAY, RIGHT INTO PINE STREET, RIGHT INTO RUSSEL STREET, LEFT INTO LEOPOLD STREET, INTO MARKET ROAD, RIGHT INTO SMITH STREET, RIGHT INTO WARWICK AVENUE, LEFT INTO CONNONGATE ROAD, INTO WESTERN FREEWAY (N3), WESTBOUND, ALONG N3, LEFT INTO AN OFF-RAMP TO BRICKFIELD ROAD, ALONG BRICKFIELD ROAD INTO ALPINE ROAD, (OUTBOUND JOURNEY: TURN LEFT STANLEY COPLEY DRIVE AND PROCEED TO RANK OUTSIDE KING GEORGE V HOSPITAL, INBOUND JOURNEY: FROM RANK OUTSIDE KING GEORGE V HOSPITAL ALONG STANLEY COPLEY DRIVE, TURN RIGHT INTO BRICKFIELD), TURNING RIGHT INTO RANDLES ROAD, LEFT INTO AN OFF-RAMP TO THE WESTERN FREEWAY (N3), EASTBOUND, ALONG THE N3 INTO OLD DUTCH ROAD INTO ALICE STREET. TURNING RIGHT INTO SOLDIERS WAY AND PROCEED TO THE END POINT ON SOLDIERS WAY, RANK 53A ALTERNATIVELY: PROCEED WITH ALPINE ROAD, TURN LEFT INTO FOXGLOVE PLACE, LEFT INTO MUSCARI ROAD, LEFT INTO NERINA ROAD AND RIGHT INTO STANLEY COPLEY DRIVE TO THE RANK OUTSIDE KING GEORGE V HOSPITAL AND RETURN NB: PASSENGERS TO BE PICKED UP AND DROPPED OFF AT THE TAXI STOPS PROVIDED AND AUTHORISED BY THE MUNICIPALITY. RESTRICTED FROM PICKING UP PASSENGERS ALONG THE INNER CIRCLE ROUTE.



LGKZNG06-2017-MAY

REGION: ALL

12.3 FROM DURBAN TO SYDENHAM AND RETURN.

FROM TAXI RANK 53A ON SOLDIERS WAY, ALONG SOLDIERS WAY, RIGHT INTO PINE STREET, RIGHT INTO RUSSELL STREET, LEFT INTO LEOPOLD STREET, INTO MARKET ROAD, RIGHT INTO SMITH STREET, RIGHT INTO WARWICK AVENUE, LEFT INTO CANONGATE ROAD, INTO THE WESTERN FREEWAY (N3), WESTBOUND, ALONG N3, LEFT INTO AN OFF-RAMP TO BRICKFIELD ROAD, ALONG BRICKFIELD ROAD, INTO ALPINE ROAD, LEFT INTO FOXGLOVE PLACE, TURNING AROUND GOING UP DAHLIA ROAD, TURNING RIGHT INTO MUSCARI ROAD, LEFT INTO NERINA ROAD, LEFT INTO STANLEY COPLEY DRIVE, LEFT INTO LUPIN ROAD AROUND THE TRAFFIC CIRCLE, INTO TULIP ROAD, AROUND THE CIRCLE INTO CROCUS ROAD, INTO DAHLIA ROAD, TURNING RIGHT INTO LARKSPUR ROAD, THEN TURNING LEFT INTO ALPINE ROAD, PROCEED ALONG ALPINE ROAD INTO INTERSITE AVENUE, THEN LEFT INTO ILALA ROAD, INTO SUPPLY ROAD, LEFT INTO ELECTRON ROAD, INTO ROYAL PALM, RIGHT INTO INTERSITE AVENUE, INTO ALPINE ROAD PROCEED INTO BRICKFIELD ROAD, TURNING RIGHT INTO RANDLES ROAD, LEFT INTO AN OFF-RAMP TO THE WESTERN FREEWAY (N3), EASTBOUND, ALONG THE N3, TURNING RIGHT INTO BROAD STREET, THEN LEFT INTO WEST STREET, LEFT INTO ALWAL STREET, LEFT INTO ORDINANCE ROAD, LEFT INTO SOLDIERS WAY AND PROCEED TO THE END POINT ON SOLDIERS WAY, 53A.

NB: PASSENGERS TO BE PICKED UP AND DROPPED OFF AT THE TAXI STOPS PROVIDED AND AUTHORISED BY THE MUNICIPALITY. RESTRICTED FROM PICKING UP PASSENGERS ALONG THE INNER CIRCLE ROUTE.



LGKZNG06-2017-MAY

REGION: ALL

Application Number: APP0088684

Applicant: PT NGWENYA ID NO. 6803126161083

Association: KWA-MASHU TAXI OWNERS

ASSOCIATION

Existing Licence Holder: L MNIKATHI 5)

ID NO. 9301255377080

7) Type of application: NORMAL TRANSFER

9) Vehicle Type: MINIBUS

- Gazette Number: LGKZNG06-2017-MAY 2)
- 4) **Applicant Address:** P459 IMBIZA ROAD KWA-MASHU 4360
- **Existing Licence Holder Address:** 6) K100 MPANGELE RD

KWAMASHU 4360

- **Operating Licence Number:** 8) LGKZN1403001287
- 10) 1 X 15 (SEATED) + 0 (STANDING)

11) Region: GREATER NORTH

- 12 1 MALANDELA ROAD, INANDA ROAD, INANDA HIGHWAY, RIGHT INTO THE M19, ALONG M19, LEFT INTO SHEPSTONE ROAD, INTO BEVISS ROAD, RIGHT INTO OLD MAIN ROAD (M31), LEFT INTO CROMPTON STREET, RIGHT INTO HILL STREET AND PROCEED TO THE TAXI RANK IN HILL STREET.
- 12.2 FROM KWA-MASHU TO PINETOWN MALANDELA ROAD, INANDA ROAD, INANDA HIGHWAY, RIGHT INTO THE M19, ALONG M19, LEFT INTO SHEPSTONE ROAD, INTO BEVISS ROAD, RIGHT INTO OLD MAIN ROAD (M31),LEFT INTO CROMPTON STREET, RIGHT INTO HILL STREET AND PROCEED TO THE TAXI RANK IN HILL STREET.
- 12.3 FROM KWAMASHU SECTIONS C,D,& B,K & J AND L & M TO DURBAN

2.1 C, D & B:

UBUBANE ROAD, RIGHT INTO ISIGWEGWE ROAD, INTO ISIPINGO ROAD, LEFT INTO AMANZIMTOTI ROAD, LEFT INTO MALANDELA ROAD, INTO INANDA ROAD, INTO INANDA HIGHWAY, RIGHT INTO N2, INTO WESTERN FREEWAY (N3) ALONG WESTERN FREEWAY (N3), LEFT TO BEREA ROAD NORTH, OLD DUTCH ROAD, ALICE STREET, RIGHT INTO GREY STREET, LEFT INTO COMMERCIAL, LEFT INTO FIELD TO SOLDIER'S WAY TAXI RANK.

AI TERNATIVEI Y

FROM COMMERCIAL ROAD, RIGHT GARDNER STREET, RIGHT INTO PINE STREET INTO WESTERN FREEWAY.

ALTERNATIVELY.

MALANDELA ROAD, M25, N2, INTO WESTERN FREEWAY (N3).

2.2 K & J

NKONJANE ROAD, LEFT INTO SIGWACA ROAD, RIGHT INTO PHOTHWE ROAD, RIGHT INTO MPANGELE ROAD, LEFT INTO MCAKA ROAD, LEFT INTO MKHIWANE ROAD, RIGHT INTO NYALA ROAD, INTO UNDLONDLO ROAD, RIGHT INTO MALANDELA ROAD, INANDA ROAD, INTO INDANDA HIGHWAY, RIGHT INTO N2 INTO WESTERN FREEWAY (N3) EAST BOUND, ALONG TO WESTERN FREEWAY (N3), LEFT TO BEREA ROAD NORTH,INTO OLD DUTCH ROAD, ALICE STREET, RIGHT INTO GREY STREET, LEFT INTO COMMERCIAL, LEFT INTO FIELD, TO SOLDIER'S WAY TAXI RANK.

ALTERNATIVELY

FROM COMMERCIAL ROAD, RIGHT INTO GARDNER STREET, RIGHT INTO PINE STREET TO WESTERN FREEWAY.

ALTERNATIVELY.

MALANDELA ROAD, M25, N2, INTO WESTERN FREEWAY (N3).

2.3. L & M:

BHEJANE ROAD, RIGHT INTO HLOBANE ROAD, LEFT INTO LUTHULI ROAD, RIGHT INTO ZULU ROAD, LEFT INTO NTOMBELA ROAD, RIGHT INTO MALANDELA ROAD, INTO INANDA ROAD, INTO INANDA



LGKZNG06-2017-MAY

REGION: ALL

HIGHWAY, RIGHT INTO N2 WESTERN FREEWAY (N3) EAST BOUND, ALONG TO WESTERN FREEWAY (N3), LEFT TO BEREA ROAD, INTO OLD DUTCH ROAD, ALICE STREET, RIGHT INTO GREY STREET, LEFT INTO COMMERCIAL, LEFT INTO FIELD STREET, TO SOLDIER'S WAY TAXI RANK.

ALTERNATIVELY.

FROM COMMERCIAL ROAD, RIGHT INTO GARDNER STREET, RIGHT INTO PINE STREET TO WESTERN FREEWAY.

ALTERNATIVELY.

MALANDELA ROAD, M25, N2, INTO WESTERN FREEWAY (N3).

AI TERNATIVEI Y

NYALA ROAD, LEFT INTO PHITHI, INTO MDONI ROAD, NYALA, INTO MBONDWE ROAD, RIGHT INTO SIBISI ROAD, INTO MKHWANAZI ROAD, LEFT INTO MAKHATHINI ROAD, LEFT INTO MLANGENI ROAD, LEFT INTO NTOMBELA ROAD INTO INANDA ROAD, INTOINANDA HIGHWAY, RIGHT INTO N2 INTO WESTERN FREEWAY (N3) EAST BOUND, ALONG TO WESTERN FREEWAY (N3), LEFT TO BEREA ROAD NORTH, INTO OLD DUTCH ROAD, ALICE STREET, RIGHT INTO GREY STREET, LEFT INTO COMMERCIAL, LEFT INTO FIELD STREET, TO SOLDIER'S WAY TAXI RANK.

ALTERNATIVELY.

FROM COMMERCIAL ROAD, RIGHT INTO GARDNER STREET, RIGHT INTO PINE STREET TO WESTERN FREEWAY.

ALTERNATIVELY.

MALANDELA ROAD, M25, N2 INTO WESTERN FREEWAY (N3).

12.4 FROM KWA-MASHU TAXI RANK, INTO MALANDELA ROAD, INTO INANDA ROAD, INTO INANDA HIGHWAY, RIGHT INTO N2, INTO WESTERN FREEWAY (N3) ALONG THE WESTERN FREEWAY (N3), LEFT INTO BEREA ROAD NORTH, INTO OLD DUTCH ROAD, ALICE STREET, RIGHT INTO GREY STREET, LEFT INTO COMMERCIAL, LEFT INTO FIELD STREET TO SOLDIER'S WAY TAXI RANK.

FROM COMMERCIAL ROAD, TURN RIGHT INTO GARDNER STREET, RIGHT INTO PINE STREET TO WESTERN FREEWAY.

FROM SOLDIER'S WAY TAXI RANK, TO FIELD STREET, LEFT INTO LEOPOLD STREET, TO CANNONGATE ROAD, INTO WESTERN FREEWAY (N3), INTO N2, INANDA ROAD OFF-RAMP, INANDA HIGHWAY, MALANDELA ROAD.

- 12.5 FROM APPROVED TAXI RANK IN KWA-MASHU TO APPROVED TAXI RANK IN STANGER TO VERULAM ALONG MALANDELA ROAD, RIGHT INTO M25, LEFT INTO THE N2, ALONG THE N2 LEFT INTO M41, ALONG THE M41 RIGHT INTO WICK STREET, LEFT INTO IRELAND STREET, RIGHT INTO WICK STREET, RIGHT INTO R102, PROCEED ALONG R102 TO STANGER DIRECT AND RETURN.
- 12.6 KWA-MASHU TAXI RANK TO POINT.

INWARDS: FROM KWA-MASHU TAXI RANK INTO MALANDELA ROAD, INTO M25 INTO NORTH COAST ROAD, INTO UMGENI ROAD, LEFT INTO ARGYLE ROAD, RIGHT INTO BRICKHILL ROAD, INTO POINT ROAD, DIRECT AND RETURN.

OUTWARDS: FROM POINT ROAD, RIGHT INTO BAY TERRACE ROAD, RIGHT INTO STANGER STREET, INTO ARGYLE ROAD, INTO UMGENI ROAD, INTO M25, LEFT INTO MALANDELA ROAD, INTO KWA-MASHU TAXI RANK.



LGKZNG06-2017-MAY

REGION: ALL

12.7 KWA-MASHU TAXI RANK TO KWAMASHU L & M (WITHIN TOWNSHIP).

FROM KWA-MASHU TO CROSSROADS

KWA-MASHU TAXI RANK TO CROSSROAD VIA MALANDELA ROAD, LEFT INTO BHEJANE ROAD, RIGHT INTO HLOBANE ROAD, LEFT INTO NDLONDLO ROAD, LEFT INTO LUTHULI ROAD, RIGHT INTO ZULU ROAD, LEFT INTO NTOMBELA ROAD INTO MALANDELA ROAD (CROSSROAD TAXI RANK).

10.2 FROM KWA-MASHU TO M SECTION (NHLUNGWANE).

FROM KWA-MASHU TAXI RANK VIA MALANDELA ROAD LEFT INTO BHEJANE ROAD, LEFT INTO NYALA ROAD LEFT INTO MPUKANE ROAD, RIGHT INTO NYALA ROAD, LEFT INTO BUNGEZI ROAD, RIGHT INTO NTUZUMA ACCESS ROAD, RIGHT INTO M25, INTO BESTER TAXI RANK AND RETURN ALONG THE SAME ROLITE

10.3 FROM KWA-MASHU TO BESTER

FROM KWA-MASHU TAXI RANK TO BESTER VIA MALANDELA ROAD, INTO BHEJANE ROAD, LEFT INTO SIBISI ROAD, RIGHT INTO NYALA ROAD, RIGHT INTO BUNGEZI ROAD, RIGHT INTO NTUZUMA ACESS ROAD. TO BESTER RANK AND RETURN ALONG THE SAME ROUTE.

10.4 FROM KWA-MASHU TO L SECTION

KWA-MASHU TAXI RANK INTO MALANDELA ROAD, INTO BHEJANE ROAD, LEFT INTO NYALA ROAD, INTO MBONDWE ROAD,RIGHT INTO INGCEBO DRIVE, LEFT INTO IMBONDWE ROAD, LEFT INTO PHITHI ROAD.DIRECT AND RETURN.

10.5 FROM KWA-MASHU TAXI RANK TO N SECTION.

FROM KWA-MASHU TAXI RANK INTO MALANDELA ROAD, INTO BHEJANE ROAD, LEFT INTO NYALA ROAD, INTO UNDIYAZANA DRIVE, LEFT INTO MBONDWE ROAD, LEFT INTO EGUGWINI STREET, LEFT INTO UMATHINTA DRIVE, LEFT INTO IBOHLOLOLO DRIVE, AND RETURN ALONG THE SAME ROUTE.

10.6 KWA-MASHU TAXI RANK TO K & J.

FROM KWA-MASHU TAXI RANK INTO MALANDELA ROAD, RIGHT INTO MKHIWANE ROAD, LEFT INTO MCAKA ROAD, RIGHT INTO MPANGELE ROAD, LEFT INTO PHOTHWE ROAD, LEFT INTO QOPHAMUTHI ROAD, LEFT INTO SAGWACA ROAD, RIGHT INTO NKONJANE ROAD LEFT INTO MALANDELA ROAD, AND RETURN TO THE RANK.

12.8 3 A. FROM APPROVED TAXI RANK IN KWA-MASHU TO APPROVED TAXI RANK IN PINETOWN VIA BESTER, CROSSROADS DIRECT AND RETURN.ALONG MALANDELA ROAD, LEFT INTO BHEJANE ROAD, ALONG BHEJANE ROAD, LEFT INTO SIBISI ROAD, RIGHT INTO NYALA ROAD, RIGHT INTO BHUNGEZI ROAD, RIGHT INTO NTUZUMA ACCESS, RIGHT INTO M25 ON- RAMP AND PROCEED TO BESTER'S TAXI RANK.

ALONG MALANDELA ROAD, LEFT INTO BHEJANE ROAD, RIGHT INTO ZULU ROAD, LEFT INTO NTOMBELA ROAD, LEFT INTO MALANDELA ROAD AND PROCEED TO CROSSROADS TAXI RANK.

FROM THE RANK AT KWA-MASHU STATION ALONG ANY OF THE ROUTES ABOVE INTO AND ALONG MALANDELA ROAD, INTO INANDA ROAD, RIGHT INTO THE N2, RIGHT INTO M19, ALONG THE M19, INTO ST.JOHN AVENUE, RIGHT INTO OLD MAIN ROAD (M31), LEFT INTO CROMPTON ROAD, RIGHT INTO HILL STREET AND PROCEED TO THE TAXI RANK.

12.9 6.A. KWA-MASHU TO VERULAM VIA GHANDI HOSPITAL.

KWA-MASHU STATION, INTO MALANDELA ROAD, INTO HUNSLET ROAD, RIGHT INTO ABERDARE DRIVE, LEFT INTO PHOENIX HIGHWAY, LEFT INTO R102, ALONG R102, RIGHT INTO WICKS STREET, LEFT INTO IRELAND STREET, RIGHT INTO MOSS STREET RIGHT INTO WICKS STREET, LEFT INTO R102, ALONG R102, RIGHT INTO NORTHERN DRIVE, RIGHT INTO PHOENIX HIGHWAY, RIGHT INTO INDUSTRIAL PARK ROAD, INTO NTUZUMA ACCESS ROAD, LEFT INTO BHUNGEZI ROAD, LEFT INTO NYALA, RIGHT INTO BHEJANE ROAD AND PROCEED TO THE RANK ON MALANDELA ROAD AT KWA-MASHU STATION.



LGKZNG06-2017-MAY

REGION: ALL

12.10 KWA-MASHU TAXI RANK TO B & D ROUTES.

FROM KWA-MASHU B RANK TO KWA-MASHU TAXI RANK (UMSUNDUZI ROAD) INTO AMANZIMTOTI ROAD, UBUBANE ROAD, LEFT INTO ISIHLABELELO ROAD, LEFT INTO SIKHINDI ROAD, LEFT INTO GIYA ROAD. RIGHT INTO

PHEPHELO ROAD, RIGHT INTO MQHINO ROAD, RIGHT INTO THABATHA ROAD, RIGHT INTO SIKHINDI ROAD AND BACK TO ISIHLABELELO ROAD, VIA UMBANDO ROAD, INTO SIGWEGWE ROAD, INTO UMSUNDUZI ROAD TO KWA-MASHU TAXI RANK (UMSUNDUZI RANK) AND BACK WITH THE SAME ROUTE TO C.B & D.

- 12.11 9.A. CROSSROADS TAXI RANK TO KWA-MASHU STATION VIA C & D.
 - 1. FROM CROSSROADS TAXI RANK TO C & D VIA MALANDELA ROAD, INTO UBUBANE ROAD, RIGHT INTO SIGWEGWE ROAD, LEFT INTO INGOME ROAD, RIGHT INTO AMANZIMTOTI ROAD, RIGHT INTO ISIPINGO ROAD AND RETURN BACK ALONG THE SAME ROUTE.
 - 2. FROM CROSSROADS TAXI RANK TO KWA-MASHU STATION VIA MALANDELA ROAD, RIGHT INTO NTOMBELA ROAD, RIGHT INTO ZULU ROAD, LEFT INTO LUTHULI ROAD, RIGHT INTO NDLONDLO ROAD, RIGHT INTO HLOBANI ROAD, LEFT INTO BHEJANE ROAD INTO KWA-MASHU TAXI RANK (MALANDELA ROAD) AND RETURN ALONG THE SAME ROUTE.
- 12.12 FROM KWAMASHU TAXI RANK, INTO MALANDELA ROAD, INTO INANDA ROAD, INTO INANDA HIGHWAY, RIGHT INTO N2, INTO WESTERN FREEWAY (N3) ALONG THE WESTERN FREEWAY (N3) LEFT INTO BEREA ROAD NORTH, INTO OLD DUTCH ROAD, ALICE STREET, RIGHT INTO GREY STREET, LEFT INTO COMMERCIAL LEFT INTO FIELD STREET TO SOLDIER'S WAY TAXI RANK.

FROM COMMERCIAL ROAD RIGHT INTO GARDNER STREET, RIGHT INTO PINE STREET, TO WESTERN FREEWAY.

FROM DURBAN BACK TO KWAMASHU FROM SOLDIER'S WAY TAXI RANK, TO FIELD STREET, LEFT INTO LEOPOLD STREET, TO CANNONGATE ROAD, INTO WESTERN FREEWAY (N3), INTO N2, INANDA ROAD OFF-RAMP, INANDA HIGHWAY, MALANDELA ROAD.

12.13 FROM ALONG MALANDELA ROAD, LEFT INTO BHEJANE ROAD, ALONG BHEJANE ROAD, LEFT INTO SIBISI ROAD, RIGHT INTO NYALA ROAD, RIGHT INTO BHUNGEZI ROAD, RIGHT INTO NTUZUMA ACCESS, RIGHT INTO M25 ON-RAMP AND PROCEED TO BESTER'S TAXI RANK. * ALONG MALANDELA ROAD, LEFT INTO BHEJANE ROAD, RIGHT INTO ZULU ROAD, LEFT INTO NTOMBELA ROAD, LEFT INTO MALANDELA ROAD AND PROCEED TO CROSSROADS TAXI RANK.

FROM THE RANK AT KWAMASHU STATION ALONG ANY OF THE ROUTES ABOVE INTO AND ALONG MALANDELA ROAD, INTO INANDA ROAD, RIGHT INTO N2, RIGHT INTO M19, ALONG THE M19, INTO ST JOHN AVENUE, RIGHT INTO OLD MAIN ROAD (M31), LEFT INTO CROMPTON ROAD, RIGHT INTO HILL STREET AND PROCEED TO THE TAXI RANK.

- 12.14 FROM APPROVED TAXI RANK IN KWAMASHU TO APPROVED TAXI RANK IN STANGER VIA VERULAM ALONG MALANDELA ROAD, RIGHT INTO M25 ,LEFT INTO THE N2, ALONG THE N2, LEFT INTO M41, ALONG THE M41, RIGHT INTO WICK STREET, LEFT INTO IRELAND STREET, RIGHT INTO WICK STREET, RIGHT INTO R102, PROCEED ALONG R102 TO STANGER DIRECT AND RETURN.
- 12.15 FROM KWAMASHU STATION, INTO MALANDELA ROAD, INTO HUNSLET ROAD, RIGTHT INTO ABERDARE DRIVE, LEFT INTO PHOENIX HIGHWAY, LEFT INTO R102, ALONG R102, RIGHT INTO WICKS STREET, LEFT INTO IRELAND STREET, RIGHT INTO MOSS STREET, RIGHT INTO WICKS STREET, LEFT INTO R102, ALONG R102, RIGHT INTO NORTHERN DRIVE, RIGHT INTO PHOENIX HIGHWAY, RIGHT INTO INDUSTRIAL PARK ROAD, INTO NTUZUMA ACCESS ROAD, LEFT INTO BHUNGEZI ROAD, LEFT INTO NYALA, RIGHT INTO BHEJANE ROAD AND PROCEED OT THE RANK ON MALANDELA ROAD AT KWAMASHU STATION.
- 12.16 FROM KWAMASHU TAXI RANK INTO MALANDELA ROAD, INTO M25 INTO NORTH COAST ROAD, INTO UMGENI ROAD, LEFT INTO ARGYLE ROAD, RIGHT INTO BRICKHILL ROAD, INTO POINT ROAD, DIRECT AND RETURN.
 OUTWARDS

FROM POINT ROAD, RIGHT INTO BAYTERRACE ROAD, RIGHT INTO STANGER STREET, INTO ARGYLE ROAD, INTO UMGENI ROAD, INTO MALANDELA ROAD, INTO KWAMASHU TAXI RANK.



LGKZNG06-2017-MAY

REGION: ALL

12.17 FROM KWAMASHU B RANK TO KWAMASHU TAXI RANK (UMSUNDUZI ROAD) INTO AMANZIMTOTI ROAD, UBUBANE ROAD, LEFT INTO ISIHLABELELO ROAD, LEFT INTO SIKHINDI ROAD, LEFT INTO GIYA ROAD, RIGHT INTO PHEPHELO ROAD, RIGHT INTO MQHINO ROAD, RIGHT INTO THABATHA ROAD, RIGHT INTO SIKHINDI ROAD BACK INTO ISIHLABELELO ROAD, VIA UMBANDO ROAD, INTO SIGWEGWE ROAD, INTO UMSUNDUZI ROAD TO KWAMASHU TAXI RANK (UMSUNDUZI RANK) AND BACK WITH THE SAME ROUTE TO C, B & D.

12.18 (H) CROSSROADS TAXI RANK TO KWAMASHU STATION VIA C & D.

1. FROM CROSSROADS TAXI RANK TO C & D VIA MALANDELA ROAD, INTO UBUBANE ROAD, RIGHT INTO SIGWEGWE ROAD, LEFT INTO INGOME ROAD, RIGHT INTO AMANZIMTOTI ROAD, RIGHT INTO ISIPINGO ROAD AND RETURN BACK ALONG THE SAME ROUTE.

2. FROM CROSSROADS TAXI RANK TO KWAMASHU STATION VIA MALANDELA ROAD, RIGHT INTO NTOMBELA ROAD, RIGHT INTO ZULU ROAD, LEFT INTO LUTHULI ROAD, RIGHT INTO NDLONDLO ROAD, RIGHT INTO HLOBANI ROAD, LEFT INTO BHEJANE ROAD INTO KWAMASHU TAXI RANK (MALANDELA ROAD) AND RETURN ALONG THE SAME ROUTE BACK.

12.19 FROM KWAMASHU TAXI RANK VAIA MALANDELA ROAD, LEFT INTO BHEJANE ROAD, RIGHT INTO NYALA ROAD, LEFT INTO MPUKANE ROAD, RIGHT INTO NYALA ROAD, INTO BUNGEZI RIGHT INTO NTUZUMA ACCESS ROAD, RIGHT INTO M25, INTO BESTER TAXI RANK AND RETURN ALONG THE SAME ROUTE BACK

FROM KWAMASHU TAXI RANK TO BESTER VIA MALANDELA ROAD, INTO BHEJANE ROAD, LEFT INTO SIBISI ROAD, RIGHT INTO NYALA ROAD, RIGHT INTO BUNGEZI ROAD, RIGHT INTO NTUZUMA ACCESS ROAD, TO BESTER RANK AND RETURN SAME ROUTE BACK.

FROM KWAMASHU TAXI RANK VIA MALANDELA ROAD, INTO BHEJANE ROAD, LEFT INTO MPUNZI ROAD, RIGHT INTO NYALA ROAD, LEFT INTO MBONDWE ROAD, LEFT INTO INGCEBO DRIVE, LEFT INTO IMBONDWE ROAD, LEFT INTO PHITHI ROAD, DIRECT RETURN.

- 12.20 FROM KWAMASHU TAXI RANK INTO MALANDELA ROAD, RIGHT INTO MKHIWANE ROAD, LEFT INTO MCAKA ROAD, RIGHT INTO MPANGELE ROAD, LEFT INTO PHOTHWE ROAD, LEFT INTO QOPHAMUTHI ROAD, LEFT INTO SAGWACA ROAD, RIGHT INTO NKONJANE ROAD, LEFT INTO MALANDELA ROAD AND RETURN TO THE RANK.
- 12.21 2. FROM KWAMASHU SECTIONS C, D& B, K & J & L & M TO DURBAN.

2.1. C, D & B.

UBUBANE ROAD, RIGHT INTO ISIGWEGWE ROAD, INTO ISIPINGO ROAD, LEFT TO UMANZIMTOTI ROAD, LEFT INTO MALANDELA ROAD, INTO INANDA ROAD INTO INANDA HIGHWAY, RIGHT INTO N2, INTO WESTERN FREEWAY (N3) ALONG WESTERN FREEWAY (N3), LEFT TO BEREA ROAD, OLD DUTCH ROAD, ALICE STREET, RIGHT INTO GREY STREET, LEFT INTO COMMERCIAL, LEFT INTO FIELD STREET TO SOLDIER'S WAY TAXI RANK.

ALTERNATIVELY.

FROM COMMERCIAL ROAD, RIGHT GARDNER STREET, RIGHT INTO PINE STREET INTO WESTERN FREEWAY.

ALTERNATIVELY.

MALANDELA ROAD, M25, N2, INTO WESTERN FREEWAY (N3).

2.2 K & J

NKONJANE ROAD, LEFT INTO SAGWACA ROAD, RIGHT INTO PHOTHWE ROAD, RIGHT INTO MPANGELE ROAD, LEFT INTO MCAKA ROAD, LEFT INTO MKHIWANE ROAD, RIGHT INTO NYALA ROAD, INTO UNDLONDLO ROAD,RIGHT INTO MALANDELA ROAD, INANDA ROAD, INTO INANDA HIGHWAY,RIGHT INTO N2 INTO WESTERN FREEWAY (N3) EAST BOUND, ALONG TO WESTERN FREEWAY (N3) LEFT TO BEREA ROAD NORTH, INTO OLD DUTCH ROAD, ALICE STREET, RIGHTINTO GREY STREET, LEFT INTO COMMERCIAL,LEFT INTO FIELD STREET, TO SOLDIER'S WAY TAXI RANK.

ALTERNATIVELY.

FROM COMMERCIAL ROAD, RIGHT INTO GARNER STREET, AND RIGHT INTO PINE STREET TO



LGKZNG06-2017-MAY

REGION: ALL

WESTERN FREEWAY.

ALTERNATIVELY.

MALANDELA ROAD, M25, N2 INTO WESTERN FREEWAY (N3).

2.3 L & M.

BHEJANE ROAD, RIGHT INTO HLOBANE ROAD, LEFT INTO NDLONDLO ROAD, LEFT INTO LUTHULI ROAD, RIGHT INTO ZULU ROAD, LEFT INTO NTOMBELA ROAD, RIGHT INTO MALANDELA ROAD, INTO INANDA ROAD, INTO INANDA HIGHWAY, RIGHT INTO N2 INTO WESTERN FREEWAY (N3) EAST BOUND, ALONG TO WESTERNFREEWAY (N3), LEFT TO BEREA ROAD NORTH, INTO OLD DUTCH ROAD, ALICE STREET, RIGHT INTO GREY STREET, LEFT INTO COMMERCIAL, LEFT INTO FIELD STREET, TO SOLDIER'S WAY TAXI RANK.

ALTERNATIVELY.

FROM COMMERCIAL ROAD, RIGHT INTO GARDNER STREET, RIGHT INTO PINE STREET TO WESTERN FREEWAY.

ALTERNATIVELY.

MALANDELA ROAD, M25, N2, INTO WESTERN FREEWAY (N3).

ALTERNATIVELY.

NYALA ROAD, LEFT INTO PHITHI, INTO MDONI ROAD, NYALA INTO MBONDWE ROAD, RIGHT INTO SIBISI ROAD, INTO MKHWANAZI ROAD, LEFT INTO MLANGENI ROAD, LEFT INTO NTOMBELA ROAD INTO INANDA ROAD, INTO INANDA HIGHWAY, RIGHT INTO N2 INTO WESTERN FREEWAY (N3) EAST BOUND, ALONG TO WESTERN FREEWAY (N3), LEFT TO BEREA ROAD NORTH, INTO OLD DUTCH ROAD, ALICE STREET, RIGHT INTO GREY STREET, LEFT INTO COMMERCIAL, LEFT INTO FIELD STREET, TO SOLDIER'S WAY TAXI RANK.

ALTERNATIVELY.

FROM COMMERCIAL ROAD, RIGHT INTO GARDNER STREET, RIGHT INTO PINE STREET TO WESTERN FREEWAY.



LGKZNG06-2017-MAY

Application Number: APP0088690		Gazette Number: LGKZNG06-2017-MAY	
Applicant: MP MCHUNU ID NO. 7001295452081 Association: DALTON TAXI ASSOCIATION (PMB)		Applicant Address: KWA HADEBE STORE P O BOX 611 DALTON	
Existing Licence Holder: NOT APPLICABLE ID NO. NOT APPLICABLE		3236 Existing Licence Holder Address: NOT APPLICABLE	
Type of application: NEW OPERATING LICENCE		Operating Licence Number: NOTAVAILABLE	
Vehicle Type: MINIBUS		1 X 0 (SEATED) + 15 (STANDING)	
Region: UMGUNGUNDLOVU			
DALTON – PIETERMARITZBURG			
INBOUND FROM : DALTON – RANK NO. 1 (KPX0051) VIA P503, P36, MR52, P424, MR6, GREYTOWN, CHURCH, OLD MARKET TO LONGMARKET.ADJACENT CAPITAL CENTRE CAR PARK RANK NO. 4, (KPC0083).			
OUTBOUND.			
DALTON TO DURBAN INBOUND:FROM: DALTON RANK NO.1 (KPX0051) VIA P503, P63, P424, MR6, GREYTOWN, OHRTMANN, N3 TO DURBAN OUTBOUND:FROM DURBAN VIA N3, OHRTMANN, GREYTOWN, MR6, P424, MR25, P63, P503 TO DAI TON RANK NO.1 (KPX0051)			
DALTON – TONGAAT			
INBOUND FROM : DALTON RANK NO.1 (KPX0051) VI	4 P58	1, P156, MR25 (P2-2) TO TONGAAT.	
OUTBOUND FROM: TONGAAT VIA (P2-2), MR25, P18	1 TO	DALTON RANK NO. 1 (KPX0051).	
NO. 1 (KPX0051).)	
NJENGABANTU – DALTON			
INBOUND FROM : NJENGABANTU VIA P278, P158, P	156 TO	D DALTON RANK NO. 1 (KPX0051).	
OUTBOUND FROM: DALTON RANK NO. 1 (KPX0051) VIA I	P156, P158, P278 TO NJENGABANTU (KPX0080).	
	Applicant: MP MCHUNU ID NO. 7001295452081 Association: DALTON TAXI ASSOCIATION (PMB) Existing Licence Holder: NOT APPLICABLE ID NO. NOT APPLICABLE Type of application: NEW OPERATING LICENCE Vehicle Type: MINIBUS Region: UMGUNGUNDLOVU DALTON – PIETERMARITZBURG INBOUND FROM: DALTON – RANK NO. 1 (KPX0051) CHURCH, OLD MARKET TO LONGMARKET.ADJACEN (KPC0083). OUTBOUND. FROM: LONGMARKET STREET - ADJACENT CAPITA LONGMARKET, EAST, CHURCH, GREYTOWN, MR6, 8 (KPX0051). DALTON TO DURBAN INBOUND:FROM: DALTON RAGREYTOWN, OHRTMANN, N3 TO DURBAN OUTBOUND:FROM DURBAN VIA N3, OHRTMANDALTON RANK NO.1 (KPX0051). DALTON – TONGAAT INBOUND FROM: DALTON RANK NO.1 (KPX0051) VIA OUTBOUND:FROM TONGAAT VIA (P2-2), MR25, P18 WARTBURG DALTON INBOUND:FROM NO. 1 (KPX0054) (KPX0054). NO.1 (KPX0051). OUTBOUND FROM: TONGAAT VIA (P2-2), MR25, P18 WARTBURG DALTON INBOUND:FROM PROM: NEW HANOVER RANK NO. 1 (KPX0054) (KPX0054). NEW HANOVER- PIETERMARITZBURG ROUTE INBOUND:FROM SNEW HANOVER RANK PM6 (KPX MARKET, TO LONGMARKET STREET RANK NO. 4 AD OUTBOUND FROM: LONGMARKET STREET RANK NO. 4 AD OUTBOUND:FROM NEW HANOVER RANK MR6 (KPX MARKET, TO LONGMARKET STREET RANK NO. 4 RANK MR6 (KPX0050). INBOUND:FROM NEW HANOVER RANK MR6 (KPX00 OUTBOUND:FROM NEW HANOVER RANK MR6 (KPX00 (KPX0050). NJENGABANTU – DALTON INBOUND FROM: NJENGABANTU VIA P278, P158,	Applicant: MP MCHUNU ID NO. 7001295452081 Association: DALTON TAXI ASSOCIATION (PMB) Existing Licence Holder: NOT APPLICABLE ID NO. NOT APPLICABLE Type of application: NEW OPERATING LICENCE 8) Vehicle Type: MINIBUS 10) Region: UMGUNGUNDLOVU DALTON - PIETERMARITZBURG INBOUND FROM: DALTON - RANK NO. 1 (KPX0051) VIA P. CHURCH, OLD MARKET TO LONGMARKET.ADJACENT CAI (KPC0083). OUTBOUND. FROM: LONGMARKET STREET - ADJACENT CAPITAL CENTED (KPX0051). DALTON TO DURBAN INBOUND:FROM: DALTON RANK N. GREYTOWN, MR6, P424, (KPX0051). DALTON TO DURBAN INBOUND:FROM: DALTON RANK N. GREYTOWN, OHRTMANN, N3 TO DURBAN OUTBOUND: FROM DURBAN VIA N3, OHRTMANN, G. DALTON RANK NO.1 (KPX0051). DALTON - TONGAAT INBOUND FROM: DALTON RANK NO.1 (KPX0051) VIA P58 OUTBOUND: FROM WARTBURG RANK NO. 1 - MR25 (KPX005NO. 1 (KPX0051). UMRTBURG DALTON INBOUND FROM: NEW HANOVER RANK ? MR6 (KPX0050) MARKET, TO LONGMARKET STREET RANK NO. 4 ADJACEI (KPX0053) VIA: LONGMARKET, EAST, CHURCH, GREYTOW RANK MR6 (KPX0050). INBOUND:FROM NEW HANOVER RANK MR6 (KPX0060)VIA (KPX0050). OUTBOUND: FROM GREYTOW VIA MR6 TO NEW HANOVER RANK MR6 (KPX0050). INBOUND:FROM NEW HANOVER RANK MR6 (KPX0050)VIA (KPX0050). OUTBOUND: FROM DALTON RANK NO. 1 (KPX0050). OUTBOUND: FROM DALTON RANK NO. 1 (KPX0050).	



LGKZNG06-2017-MAY

REGION: ALL

12.9 INBOUND:FROM WARTBURG RANK NO. 1 MR25 (KPX0054)VIA P154, MR5 TO NEW HANOVER RANK MR6

(KPX00050).
OUTBOUND:FROM NEW HANOVER RANK MR6 (KPX0054) VIA MR6, P154 TO WARTBURG RANK NO.1-MR25 (KPX0054).



LGKZNG06-2017-MAY

	Province	ot Kwazulu-Natal		REGION: ALL
1)	Application Number: A	PP0088695	2)	Gazette Number: LGKZNG06-2017-MAY
3)	Applicant: S THABETH ID NO. 5707175371082 Association: MASIBAN ASSOCIATION	IE IBISANE TAXI OWNERS	4)	Applicant Address: P.O. BOX 09 JOZINI KWAZULU-NATAL 3969
5)	Existing Licence Holder: NOT APPLICABLE ID NO. NOT APPLICABLE		6)	Existing Licence Holder Address: NOT APPLICABLE
7)	Type of application: N	EW OPERATING LICENCE	8)	Operating Licence Number: LKNKZN0112395
9)	Vehicle Type: MINIBUS	Vehicle Type: MINIBUS TAXI		1 X 9-16 (SEATED) + 0 (STANDING)
11)	Region: UMKHANYAKI	Region: UMKHANYAKUDE		
12.1	MASIBAMBISANE L FROM MKUZE TAXI RIGHT TO P444 TO			RN RIGHT P236 TURN RIGHT P444 TURN AND DROP ON THE SAME ROUTES.
12.2	FROM MKUZE TAX	I RANK TO MSELENI MKUZE RN BACK PICK AND DROP O		RIGHT P236 TURN RIGHT P444 TO MSELENI E ROUTES.
12.3	FROM MKUZE TAX	I RANK TO KWAJOBE MKUZE E AND RETURN BACK AND [N RIGHT P236 TURN RIGHT P444 TURN RIGHT
12.4	FROM MKUZE TAX			JRN RIGHT P522 BHAMBANANA TURN LEFT C AND PICK AND DROP ON THE SAME
12.5	FROM MKUZE TO N	MANYISENI CLINIC MKUZE N NIC AND RETURN TO THE S		SHT BHAMBANANA TURN LEFT P443 TO D1841 ES PICK AND DROP.
12.6	FROM MKUZE TAXI TO INGWAVUMA AI	ND RETURN BACK PICK AND	DROP ON	RN RIGHT P522 BHAMANANA TURN LEFT P443 THE SAME ROUTES .MKUZE TO INGWAVUMA .VUMA AND RETURN PICK AND DROP ON THE
12.7	FROM MKUZE TAX	I RANK TO INGWAVUMA MKU UMA AND RETURN PICK ANI		RN RIGHT P522 TURN LEFT D 850 TURN LEFT THE SAME ROUTES
12.8	FROM MKUZE TAXI			GHT P522 BHAMBANANA TURN RIGHT P443 SAME ROUTES PICK AND DROP
12.9	FROM MKUZE TAXI	RANK TO HLUHLUWE MKUZ AXI RANK AND SAME ROUT		N LEFT TO HLUHLUWE AND RETURN PICK AND
12.1	FROM MKUZE TAXI	I RANK TO MTUBATUBA MKU AND DROP TO MKUZE TAXI		ANK EAGLE TO N2 TURN R102 TO MTUBATUBA O SAME ROUTES



LGKZNG06-2017-MAY

	Province of KwaZulu-Natal	REGION: ALL
12.11	ROUTE 18 FROM MKUZE TAXI RANK TO EMPANGENI MKUZE TAXI RANK EAGLE TO N2 I AND EMPANGENI TO NKWALINI P393 RETURN PICK AND DROP TO MKUZE TAROUTES	
12.12	ROUTE 19 FROM MKUZE TAXI RANK TO KWANGWANASE, MKUZE N2 TURN RIGHT P522 RIGHT TO KWANGWANASE AND RETURN BACK PICK AND DROP ON THE RO	
12.13	ROUTE 20 FROM MKUZE TAXI RANK TO JOZINI MKUZE P2-8 TURN RIGHT P236 TURN LE TO JOZINI TOWN RETURN BACK PICK AND DROP ON THE SAME ROUTES	EFT P449 TURN LEFT P522
12.14	ROUTE 21. FROM MKUZE TO CARLTONVILLE TURN LEFT KELBE ROAD TURN RIGHT EAGLE ROAD TO RIGHT TO KINGFISH STRAIGHT TO PONGOLA, PIET RETIEF ERMELO TURN RIGHT EAGLE ROAD TO	
12.15	ROUTE 22.	
12.15	FROM APPROVED TAXI RANK IN MKUZE TO PARK CITY IN JOHANNESBURG TURN LEFT KLEBE ROAD TURN RIGHT EAGLE ROAD TURN RIGHT TO KINGF TO PONGOLA, PIET RETIEF, EMELO TURN RIGHT R23 TURN LEFT R21 TURN MURRAY STREET R29 TO BETHAL, TURN LEFT R29 TRIOCHARD KINROS ALE TURN RIGHT VYFDELAAN R29 TURN RIGHT R51 PAUL KRUGER HOOFWEG T TURN LEFT TO VOORTREKKER STRAIGHT TO BENONI TAXI RANK TURN TO TURN LEFT TO RISSIK TURN RIGHT DIVILLERS TO PARK CITY IN JOHANNESI JEOXLOVO TURN LEFT TO WOLMARNE AND TURN LEFT HARRISION TO DEV JOHANNESBURG AND RETURN.	RIGHT R11 TURN LEFT ENDRA, AND SPRINGS N17 URN LEFT TO BENONI R29 PIANTATION STREET M2, BURG OR TUEN LEFT
12.16	ROUTE 23 FROM:MKUZE TAXI RANK TO NONGOMA TURN LEFT TO KLEBE ROAD TURN TURN RIGHT TO KINGFISHER ROAD CROSS N2 R618 TURN RIGHT TO R66 TO DROP AND RETURN TO THE SAME ROUTE.	
12.17	ROUTE 24 FROM: MKUZE TAXI RANK TO ULUNDI TURN LEFT TO KLEBE ROAD TURN RIGHT KINGFISHER CROSS N2 TO R618 TURN RIGHT TO R66 TO ULUNDI PIC TO THE SAME ROUTE.	
12.18	ROUTE 25 FROM:MKUZE TAXI RANK TO HLABISA TAXI RANK TURN LEFT KLEBE ROAD AVE TURN RIGHT TO KINGFISHER ROAD TURN LEFT TO N2 TURN RIGHT TO TURN LEFT TO P235/2 TURN RIGHT TO HLABISA TAXI RANK PICK AND DROP SAME ROUTE.	P450 TURN LEFT TO P470
12.19	ROUTE 26 FROM:MKUZE TAXI RANK TO MASHAVANE TURN LEFT TO KLEBE ROAD TUR TURN RIGHT TO KINGFISHER TURN RIGHT TO N2 TURN RIGHT TO P522 TUR TO P443 TURN RIGHT D 1842 PICK AND DROP AND RETURN TO THE SAME R	N LEFT TO P522 TURN LEFT
12.20	ROUTE 27 FROM:MKUZE TAXI RANK TO NDONSA TURN LEFT TO KLEBE ROAD TURN RI RIGHT TO KINGFISHER ROAD TURN RIGHT TO N2 TURN RIGHT TO P522 TUR DROP AND RETURN TO THE SAE ROUTE.	
12.21	ROUTE 28 FROM:MKUZE TAXI RANK TO MANGQUNGUBEZANA TURN LEFT KLEBE ROAI TO KINGFISHER ROAD TURN LEFT TO P/8 TURN LEFT TO D 1887 PICK AND D SAME ROUTE.	



LGKZNG06-2017-MAY

	REGION: ALL
12.22	ROUTE 30 FROM:MKUZE TAXI RANK TO BIVA TURN LEFT KLEBE ROAD TURN RIGHT EAGLE AVE TURN RIGHT KINGFISHER TURN RIGHT N2 TURN RIGHT P522 TURN P522 TURN P449 TURN LEFT D9 TURN RIGHT D21 STRAIGHT TO BIVA PICK & DROP AND RETURN ON THE SAME ROUTE.
12.23	ROUTE 31 FROM:MKUZE TAXI RANK TO GOLELA TURN LEFT KLEBE ROAD TURNRIGHT EAGLE TURN AVE TURN RIGHT KINGFISHER TURN RIGHT N2 TURN RIGHT TO GOLELA PICK AND DROP AND DROP AND RETURN ON THE SAME ROUTE.
12.24	ROUTE 32 FROM:MKUZE TAXI RANK TO STANGER TURN LEFT KLEBE ROAD TURN RIGHT EAGLE AVE TURN RIGHT KINGFISHER TURN LEFT N2 TURN RIGHT R102 A EMPANGENI,MTUNZINI,GINGINDLOVU,MANDENI TO MANDENI TO STANGER TAXI RANK AND RETURN ON THE SAME ROUTE.
12.25	ROUTE 33 FROM:MKUZE TAXI RANK TO MABUYAKHULU TURN LEFT KLEBE ROAD TURN RIGHT EAGLE AVE TURN RIGHT KINGFISHR TURN RIGHT N2 TURN RIGHT P522 TURN LEFT P443 TO MABUYAKHULU AND RETURN ON THE SAME ROUTE.
12.26	ROUTE 34 FROM:MKUZE TAXI RANK TO MABIBI TURN LEFT KLEBE ROAD TURN RIGHT EAGLE AVE TURN LEFT KINGFISHER TOP2-8TURN RIGHT TO P23 TURN RIGHT TO P444 TURN LEFT TO R22 TURN RIGHT TO D1850 TO MABIBI PICK AND DROP AND RETURN ON THE SAME ROUTE.
12.27	ROUTE 35 FROM:MKUZE TAXI RANK TO EBUHLENI TURN LEFT KLEBE ROAD TURN RIGHT EAGLEAVE TURN RIGHT KINGFISHER CROSS N2 TO R618 TURN LEFT D180 TURN RIGHT TOD240 TURN RIGHT D1812 PICK AND DROP AND RETURN ON THE SAME ROUTE.
12.28	ROUTE 36 FROM:MKUZE TAXI RANK TO MANABA TURN LEFT KLEBE ROAD TURN RIGHT EAGLE AVE TURN LEFT KINGFISHER TURN LEFT P2-8 TURN TO P236 TURN RIGHT TO P444 TURN LEFT D1882 PICK AND DROP AND RETURN ON THE SAME ROUTE.
12.29	ROUTE 38 FROM:MKUZE TAXI RANK TO EKUKHANYENI TURN LEFT KLEBE ROAD TURN RIGHT EAGLE AVE TURN RIGHT KINGFISHER TURN RIGHT N2 TURN RIGHT P522 TURN LEFT P443 TO BHAMBANANA TURN RIGHT P443D1842 PICK AND DROP AND RETURN ON THE SAME ROUTE.
12.30	ROUTE 39 FROM:MKUZE TAXI RANK RANK TO GERMISTONE TAXI RANK TURN LEFT KLEBE ROAD TURN RIGHT EAGLE AVE TURN RIGHT KINGFISHER TURN RIGHT STRAIGHT TO PONGOLA,PIET RETIEF,ERMELO TURN RIGHT R23 TURN LEFT MURRAY STREET R29 TO BETHAL,TRICHARD,KINROSS,LEANDRA R51 PAUL KRUGER,HOUFWEG TURN LEFT TO VOORTRKKER TO BENONI RANK TURN LEFT TO R21 OR R17 TO GERMISTONE TAXI RANK AND RETURN ON THE SAME.
12.31	ROUTE 40 FROM:MKUZE TAXI RANK TO NQUTSHINI TURN LEFT KLEBE ROAD TURN RIGHT EAGLE AVE TURN RIGHT KINGFISHER TURN LEFT N2TURN R22 TURN RIGHT D675,PICK AND DROP AND AND RETURN ON THE SAME ROUTE.
12.32	ROUTE 41 FROM:MKUZE TAXI RANK TO VRYHEID TAXI RANK TURN LEFT KLEBE ROAD TURN EAGLE AVE TURN RIGHT N2 TURN LEFT R69 TURN LEFT R66 TURN RIGHT TO TAXI RANK AND RETURN ON THE SAME ROUTE.
12.33	ROUTE 42 FROM:MKUZE TAXI RANK TO EKUHLEHLENI MKUZE N2 TURN RIGHT P522 BHAMBANANA TURN P443 TO D1841 TURN LEFT TO D1911 EKUHLEHLENI CLINIC AND PICK AND DROP ON THE SAME ROUTES.
12.34	ROUTE 43 FROM:MKUZE TO DURBAN TAXI RANK TURN RIGHT EAGLE ROAD TURN LEFT N2 TURN RIGHT EMPANGENI MTHUNZINI GINGINDLOVU STANGER UMHLALI SHAKASKRAAL TONGAAT VERULAM MOUNT EDGEMBE AVOCA TO DURBAN AND RETURN FROM MKUZE TAXI RANK TURN RIGHT EAGLE ROAD TURN LEFT TO DURBAN AND RETURN FROM MKUZE TAXI RANK TURN RIGHT EAGLE ROAD TURN LEFT TO DURBAN AND RETURN TO THE SAME ROUTES.



LGKZNG06-2017-MAY

REGION: ALL

12.35 ROUTE 44

FROM:APPRPOVED TAXI RANK IN MKUZE TO KLERSDORP TURN LEFT KLEBE ROAD TURN RIGHT EAGLE ROAD TO RIGHT TO KINGFISH TURN RIGHT N2 STRAIGHT TO PONGOLO,PIET-RETIEF,ERMELO TURN RIGHT TO R23 TURN LEFT TO R21 TURN RIGHT TO R11 TURN LEFT TO MURRAY STREET R29 TO BETHAL TURN LEFT TO R29 TRIOCHARD,KINROSE ALENDRA TURN LEFT TO R50 TURN RIGHT TO N17 TURN LEFT TO N3 TURN LEFT TO N12 TURN LEFT TO ANDERSON.

12.36 ROUTE 45

FROM APPROVED NDUMO TAXI RANK TO JOHANNESBURG TURN LEFT TO P443 TURN RIGHT TO d 1841 MANYISENI STRAIGHT TURN LEFT TO P443 TURN BHAMBANANA TURN RIGHT P522 TO JOZINI NKONKONI TURN RIGHT TO N2 PONGOLA PIET EMELO TURN RIGHT TO R23 TURN RIGHT TO R23 TURN RIGHT TO MURRAY STREET R29 TO BETHAL,TRICHARD,KINROSE DEVON SPRINGS TURN RIGHT R51 PAUL KRUGER HOOFWEG TURN LEFT TO VOORTREKKER TO BENONI RANK TURN LEFT TO R21 TO BOKSBURG TURN RIGHT TO R29 OR N17 TO GERMANY TAXI RANK TURN TO LEFT PLANTATION STREET M2 TO JOHANNESBURG TURN LEFT RISSIK AND TURN RIGHT TO DIVILLIERS TO PARK CITY AND RETURN,OR TURN TO JOESLOVO TURN LEFT TO WOLMARANE TURN LEFT TO HARRISON TURN LEFT TO DEVILLIERS TO PARK CITY AND RETURN.

12.37 ROUTE 46

FROM APPROVED TAXI RANK IN MKUZE TO WELKOM TURN LEFT KLEBE ROAD TURN EAGLE ROAD TURN RIGHT TO R11 TURN LEFT TO MURRAY STREET R29 BETHAL TRICHARD KINROSS,ALENDRA,DEVON, SPRING N17 TURN LEFT TO N3 TURN LEFT TO N12 CARITONVILLE POTCHEPSTROOM TO WELKOM RANK AND RETURN.

2)

4)



GAZETTE

LGKZNG06-2017-MAY

REGION: ALL

Gazette Number: LGKZNG06-2017-MAY

Application Number: APP0088700

Applicant: M NAIDU ID NO. 7006255200081

Association: NORTHERN SUBURBS TAXI

ASSOCIATION

5) Existing Licence Holder: V JAIRAJ

ID NO. 7312055060083

6) **Existing Licence Holder Address:**

P O BOX 564

LUXMI

3207

5 MORRISON ROAD HAYFIELDA PIETERMARITZBURG KWA-ZULU NATAL

Applicant Address:

PIETERMARITZBURG

3201

8) Operating Licence Number: LKNKZN0143738

10) 1 X 13 (SEATED) + 0 (STANDING)

Type of application: NORMAL TRANSFER

Vehicle Type: NOT AVAILABLE 11) Region: UMGUNGUNDLOVU



LGKZNG06-2017-MAY

REGION: ALL

12.1 2.NORTHDALE N0.2 –BOMBAY

INBOUND

From (Origin): Ghandi/ Madurai-in Madurai (KPR0024)

To (Destination): Freedom Square Terminal No2 -off Church (KP0001)

ROUTE

Ghandi, Bombay, Chota Motala (Old Greytown), Bhambatha (Greytown), Church.

OUTBOUND

From (Origin): Freedom Square Terminal No 2- off Church (KPC0001)

To (Destination): Ghandi/Madurai-in Madurai (KPR0024)

A Church, greytown, Old Greytown, Bombay, Ghandi.

RESTRICTIONS

Only off-loading of passengers permitted along Greytown Road from Manchester Road to Old Greytown Road, and in Ohrtmann Road from Manning Avenue to Echo Road. Along this section of the route, the loading of passengers is not permitted.

Secondary Routes:

Bangalore : Bombay – Jaipur Bombay : Ghandi – Sharjah Boshop: Church -Loop Brandaw : Bombay – Lotus

Cassimjee

Chetty : Bombay – Nullah East : Church -Loop East : Longmarket – Church

Failsworth Gaysingh

Ghandi : Longmarket – Sharjah

Hardev Jaipur

Jewirial : Bombay – Veerrappa

Jhansi

Jinnah : Sharjah –Sono
Krishnan : Nulliah – Lotus
Lahore : Bombay – Mursore
Longmarket : Murphy – East
Lotus : Bombay – Hardev
Manning: East - Orthmann
Mysore : Lahore – Old Greytown
Nulliah : Chetty – Krishnan

Old Greytown : Bombay – Mysore Old Greytown:Manchester –New Greytown

Sarojini: Bombay – Ghandi Sharjah : Bombay – Ghandi

Soni : Jinnah – sanjeevi Veerappa

This gazette is also available free online at www.gpwonline.co.za



LGKZNG06-2017-MAY

REGION: ALL

Application Number: APP0088711

Applicant: FM BHENGU **ID NO.** 7003275734082

Association: MAFUNZE MPUMUZA INADI INCWADI

T.O.A

5) Existing Licence Holder: NOT APPLICABLE

ID NO. NOT APPLICABLE

Gazette Number: LGKZNG06-2017-MAY 2)

4) **Applicant Address:** P O BOX 24842 **PIETERMARITZBURG** KWA-ZULU NATAL 3200

Existing Licence Holder Address: 6)

NOT APPLICABLE

7) Type of application: NEW OPERATING LICENCE

10) 1 X 15 (SEATED) + 0 (STANDING)

Operating Licence Number: NOTAVAILABLE

11) Region: UMGUNGUNDLOVU

9) Vehicle Type: MINIBUS

12.1 2. GIBSON GATE TO PITERMARITZBURG

> INBOUND FROM: GIBSON GATE TERMINUS - SEVONTEIN PRISON (KPV0032) ROUTE: VIA UNNAMED ROAD, D1124, MR7, EDENDALE, LONGMARKET, RETIEF, BERG TO BERG STREET RANK NO.5 - BELOW EAST (KPC0028).

OUTBOUND FROM: BERG STREET RANK, NO. 5 BELOW EAST (KPC0028). ROUTE VIA BERG, EAST, PIETERMARITZ, PINE, KEATE, EDENDALE, MR 7, D1124, UNNAMED ROAD TO GIBSON GATE TERMINUS - SEVONTEIN PRISON (KPV0032).

8)

12.2 1. MAFUNZE - PIETERMARITZBURG

INROUND

FROM: MAFUNZE ROUTE VIA D1123, D1124, MR 7, EDENDALE, LONGMARKET, RETIEF, BERG TO BERG STREET RANK NO. 5 - BELOW EAST (KPC0028).

OUTBOUND.

FROM BERG STREET RANK NO. 5 - BELOW EAST (KPC0028)"

ROUTE VIA BERG, EAST, PIETERMARITZ, PINE, KEATE, EDENDALE, MR 7, D1124, D1123 TO MAFUNZE – D1123(KPV0036)

3. ZONDI STORE TO PIETERMARITZBURG. 12.3

> INBOUND FROM: MAFAKATHINI - ZONDI STORE - D1122/P 402 (KPV0012). ROUTE VIA D1122, MR7, EDENDALE, LONGMARKET, RETIEF, BERG TO BERG STREET RANK NO.5 -BELOW EAST (KPC0028).

OUTBOUND FROM:BERG STREET RANK NO.5 BELOW EAST (KPC0028).

ROUTE VIA BERG, EAST, PIETERMARITZ, PINE, KEATE, EDENDALE, MR7, D112 TO MAFAKATHINI -ZONDI STORE - D1122/P402 (KPV0012).

12.4 4 MASWAZINI TO PIFTERMARITZBURG

INBOUND FROM: MASWAZINI TERMINUS - D1139 (KPV0084).

ROUTE VIA D1139, P402, MR7, EDENDALE, LONGMARKET, RETIEF, BERG TO BERG STREET RANK NO.5 - BELOW EAST (KPC0028).

OUTBOUND FROM: BERG STREET RANK NO.5 BELOW EAST (KPC0028)

"ROUTE VIA BERG, EAST, PIETERMARITZ, PINE, KEATE, EDENDALE, MR7, D1139 TO MASWAZINI TERMINUS - D1139 (KPV0084).

12.5 MAGWAGWA TO PIETERMARITZBURG.

INBOUND: FROM MAGWAGWA TERMINUS - P390 (KPV0016).

ROUTE: VIA P390, P399, MR7, EDENDALE, LONGMARKET, RETIEF, BERG TO EAST STREET CLINIC RANK - EAST OF BOOM (KPC0084).

OUTBOUND: FROM EAST STREET CLINIC RANK- EAST OFF BOOM (KPC0084)

ROUTE: VIA EAST, BOOM, PINE, KEATE, EDENDALE, MR7, P390, P399 TO MAGWAGWA TERMINUS - P390 (KPV0016).



LGKZNG06-2017-MAY

REGION: ALL

12.6 TAFULENI TO PIETERMARITZBURG.

INBOUND: FROM TAFULENI TERMINUS - D1128 (KPV0062)

ROUTE VIA D1128, MR7, EDENDALE, LONGMARKÈT, RETIÉF, BERG, EAST TO EAST STREET CLINIC RANK – EAST OF BOOM (KPC0084).

OUTBOUND:FROM EAST STREET CLINIC RANK- EAST OFF BOOM (KPC0084)

ROUTE VIA EAST, BOOM, PINE, KEATE, EDENDALE, MR7, D1128 TO TAFULENI TERMINUS – D1128 (KPV0062).

12.7 DINDI.

INBOUND: FROM DINDI TERMINUS – D1126 (KPV0068) TO EAST STREET CLINIC RANK – EAST OFF BOOM (KPC0084).

ROUTE: D1126, MR7, MOSES MABHIDA (EDENDALE), LANGALIBALELE (LONGMARKET), RETIEF, HOOSEN HAFFEJEE (BERG), MASUKWANA (EAST).

OUTBOUND: FROM EAST STREET CLINIC RANK – EAST OFF BOOM (KPC0084) TO DINDI TERMINUS – (KPV0068)

ROUTE: MASUKWANA (EAST), BOON, PINE, MOSES MABHIDA (EDENDALE), MR7, D1126.

ALTERNATIVE ROUTINGS

NONE

RESTRICTION

NONE

SPECIAL CONDITIONS

NONE

DISPUTES AGAINST MAFUNZE, MPUMUZA, INADI, INCWADI TAXI ASSOCIATION

NONE

12.8 9. DEEPDALE.

INBOUND FROM: DEEPDALE TO BERG STREET RANK NO9.5 - BELOW EAST (KPC0028).

ROUTE: P124, MR7, MOSES MABHIDA (EDENDALE), LANGALIBALELE (LONGMARKET), RETIEF, HOOSEN HAFFEJEE (BERG).

OUTBOUND FROM: BERG STREET RANK NO.5 – BELOW EAST (KPC0028) TO DEEPDALE.

ROUTE: HOOSEN HAFFEJEE (BERG), MASUKWANA (EAST), PIETERMARITZ, PINE, MOSES MABHIDA (EDENDALE), MR7, P124.

ALTERNATIVE ROUTINGS

NONE

RESTRICTION

NONE

SPECIAL CONDITIONS

NONE

DISPUTES AGAINST MAFUNZE, MPUMUZA, INADI, INCWADI TAXI ASSOCIATION

NONE.

CONTINUES ON PAGE 258 - PART 3



KwaZulu-Natal Province KwaZulu-Natal Province Isifundazwe saKwaZulu-Natali

Provincial Gazette • Provinsiale Koerant • Igazethi Yesifundazwe

(Registered at the post office as a newspaper) • (As 'n nuusblad by die poskantoor geregistreer) (Irejistiwee njengephephandaba eposihhovisi)


PIETERMARITZBURG

Vol. 11

15 JUNE 2017 15 JUNIE 2017 15 KUNHLANGULANA 2017 No. 1838

Part3 of 3

We all have the power to prevent AIDS



Prevention is the cure

AIDS HEWUNE

0800 012 322

DEPARTMENT OF HEALTH

N.B. The Government Printing Works will not be held responsible for the quality of "Hard Copies" or "Electronic Files" submitted for publication purposes







LGKZNG06-2017-MAY

REGION: ALL

12.9 10. NCWADI.

INBOUND FROM: NCWADI TO BERG STREET RANK NO.5 - BELOW EAST (KPC0028).

ROUTE: P121, MR7, MOSES MABHIDA (EDENDALE), LANGALIBALELE (LONGMARKET), RETIEF, HOOSEN HAFFEJEE (BERG).

OUTBOUND FROM: BERG STREET RANK NO.5 - BELOW EAST (KPC0028) TO NCWADI.

ROUTE: HOOSEN HAFFEJEE (BERG), MASUKWANA (EAST), PIETERMARITZ, PINE, MOSES MABHIDA (EDENDALE), MR7, P121.

DISPUTES AGAINST MAFUNZE, MPUMUZA, INADI, INCWADI TAXI ASSOCIATION NONE

12.10 11. QANDA.

INBOUND FROM: QANDA TERMINUS – D1127 (KPV0065) TO EAST STREET CLINIC RANK – EAST OFF BOOM (KPC0084).

ROUTE: D1127, MR7, MOSES MABHIDA (EDENDALE), LANGALIBALELE (LONGMARKET), RETIEF, HOOSEN HAFFEJEE (BERG), MASUKWANA (EAST).

OUTBOUND FROM: EAST STREET CLINIC RANK – EAST OFF BOOM (KPC0084) TO QANDA TERMINUS – D1127 (KPV0065).

ROUTÈ: MASUKWANA (EAST), BOOM, PINE, MOSES MABHIDA (EDENDALE) MR7, D1127.

ALTERNATIVE ROUTINGS

NONE

RESTRICTION

NONE

SPECIAL CONDITIONS

NONE

DISPUTES AGAINST MAFUNZE, MPUMUZA, INADI, INCWADI TAXI ASSOCIATION

NONE

12.11 ELANDSKOP.

INBOUND: FROM ELANDSKOP – ZONDI STORE TAXI TERMINUS MR7/ D1123 (KPV0023) TO BERG STREET RANK – BELOW EAST (KPC0028).

ROUTE: D1122, MR7, MOSES MABHIDA (EDENDALE), LANGALIBALELE (LONGMARKET), RETIEF, HOOSEN HAFFEJEE (BERG).

OUTBOUND: FROM EAST STREET RANK NO.5 – BELOW EAST (KPC0028) TO ELANDSKOP – ZONDI STORE TAXI TERMINUS MR &/D1122(KPV0023).

ROUTE: HOOSEN HAFFEJEE (BERG), MASUKWANA (EAST), BOOM, PIETERMARITZ, PINE, MOSES MABHIDA (EDENDALE), MR7, D1122.

ALTERNATIVE ROUTINGS.

NONE.

RESTRICTION.

NONE.

SPECIAL CONDITIONS

NONE

DISPUTES AGAINST MAFUNZE, MPUMUZA, INADI, INCWADI TAXI ASSOCIATION.



LGKZNG06-2017-MAY

REGION: ALL

Application Number: APP0088712

Applicant: AF MAJOZI ID NO. 6506225322080

Association: INKANYEZI TAXI ASSOCIATION

5) Existing Licence Holder: NOT APPLICABLE

ID NO. NOT APPLICABLE

3200

2)

4)

Existing Licence Holder Address: 6)

NOT APPLICABLE

KWA-ZULU NATAL

Applicant Address:

P O BOX 2464 **PIETERMARITZBURG**

Type of application: NEW OPERATING LICENCE

9) Vehicle Type: MINIBUS

11) Region: UMGUNGUNDLOVU

8) **Operating Licence Number: NOTAVAILABLE**

Gazette Number: LGKZNG06-2017-MAY

10) 1 X 13 (SEATED) + 0 (STANDING)

INKANYEZI - PIETERMARITZBURG (VIA CHURCH STREET)ROUTE 2 INBOUNFROM: INKANYEZI TERMINUS P56 OFFMSUNDUZI (KPX0065) VIA P566 TO END OFF P566, P477 - N3OR P1 - 5, CB 12.1 DOWNES, MARKET, N3-OHRTMANN, FITSIMMONDS, WILLOW, GUMTREE, CHURCH, RETIEF, BERG TO BERG STREET RANK NO.3 - PATON TO JAMES (KPC0026). OUTBOUND (RETURN)

FROM(ORIGIN):BERG STREET RANK NO.3 - PATON TOJAMES (KPC0026)VIA BERG ST,CHURCH,GUMTREE,WILLOW,FITZSIMMONDS,OHRTMANN,N3,P477,P566 TO INKANYEZI TERMINUS P56 OFF MSUNDUZI (KPX0065).

12.2 INKANYEZI PIETERMARITZBURG (VIA DURBAN ROAD).

ROUTE 1INBOUND FROM: INKANYEZI TERMINUS- P566 OFF MSUNDUZI (KPX0065) VIA P566 TO END TO P566, RETURN P566, UNNAMED ROAD TO ASIZENZELE SCHOOL, RETURN P566, P477- N3 OR P1-5, CB DOWNES, MARKET, N3-DURBAN, COMMERCIAL, LONGMARKET, RETIEF, BERG.

TO: BERG STREET RANK NO.3: PATON TO JAMES (KPX0065) OUTBOUND (RETURN)FROM (ORIGIN): BERG STREET RANK NO.3 ? PATON TO JAMES (KPX0065) VIA BERG, EAST, CHURCH, GUMTREE, WILLOW, FITZSIMMONDS, OHRTMANN, N3, P477, P566 TO INKANYEZI TERMINUS- P566 OFF MSUNDUNZI (KX0065)

MKUZE - CARLTONVILLE, 22077Z1205GJ10054689, KZNBRCEMP00300062.

ROUTE 21: FROM MKUZE TO CARLTONVILLE TURN LEFT KELBE ROAD TURN RIGHT EAGLE ROAD TO RIGHT TO KINGFISH ROADTURN RIGHT N2 STRAIGHT TO PONGOLA, PIET RETIEF ERMELO TURN RIGHT EAGLE ROAD TO RIGHT TO KINGFISH TURN RIGHT TO R23 TURN LEFT TO R21 MKUZE - JOHANNESBURG, 22077Z1205GJ10054691, KZNBRCEMP00300063 ROUTE 22: FROM APPROVED TAXI RANK IN MKUZE TO PARK CITY IN JOHANNESBURGTURN LEFT KLEBE ROAD TURN RIGHT EAGLE ROAD TURN RIGHT TO KINGFISH TURN TO N2 STRAIGHT TO PONGOLA, PIET RETIEF, EMELO TURN RIGHT R23 TURN LEFT R21 TURN RIGHT R11 TURN LEFT MURRAY STREET R29 TO BETHAL, TURN LEFT R29 TRIOCHARD KINROS ALENDRA, AND SPRINGS N17 TURN RIGHT VYFDELAAN R29 TURN RIGHT R51 PAUL KRUGER HOOFWEG TURN LEFT TO BENONI R29 TURN LEFT TO VOORTREKKER STRAIGHT TO BENONI TAXI RANK TURN TO PIANTATION STREET M2. TURN LEFT TO RISSIK TURN RIGHT DIVILLERS TO PARK CITY IN JOHANNESBURG OR TUEN LEFT JEOXLOVO TURN LEFT TO WOLMARNE AND TURN LEFT HARRISION TO DEVILLERS TO PARK CITY IN JOHANNESBURG AND RETURN.



LGKZNG06-2017-MAY

REGION: ALL

1) Application Number: APP0088732

Applicant: TK DLAME ID NO. 6303110424084

Association: NQUTHU DISTRICT PIONEERS TAXI

ASSOC.

5) Existing Licence Holder: MM DLAME

Type of application: NORMAL TRANSFER

ID NO. 5802045817081

2) Gazette Number: LGKZNG06-2017-MAY

4) Applicant Address: P O BOX 436 NQUTHU KWAZULU-NATAL 3135

6) Existing Licence Holder Address:

P.O.BOX 2374 NQUTHU KWAZULU-NATAL 3135

8) Operating Licence Number:

LGKZN0203000389

10) 1 X 15 (SEATED) + 0 (STANDING)

9) Vehicle Type: MINIBUS11) Region: UMZINYATHI

12.1 CONDITIONS/RESTRICTIONS

1. PASSENGERS MAY BE PICKED UP AND / OR SET DOWN ONLY DESIGNATED TAXI RANKS OR TAXI STOPS, WHICH SHALL EXCLUDE BUS STOPS.

2. ON THE INBOUND TRIP TO DURBAN, PIETERMARITZBURG, EMPANGENI, NEWCASTLE, VRYHEID, DUNDEE, LADYSMITH, AND JOHANNESBURG NO PASSENGERS MAY BE PICKED UP ON ROUTE FROM LEAVING THE MAGISTERIAL OF NQUTHU UNTIL REACHING THE DESTINATION RANK.

3. ON THE RETURN TRIP TO NQUTHU, NO PASSENGERS MAY BE SET DOWN UNTIL REACHING THE MAGISTERIAL DISTRICT OF NQUTHU.

4. ENTRY OR RANKING ON PRIVATE PROPERTY IS NOT PERMITTED WITHOUT THE WRITTENPERMISSION OF THE LANDLORD, A COPY OF WHICH MUST BE SUPPLIED TO THE BOARD BEFORE UPLIFTING THE OPERATING LICENCE

5. WITHOUT HAVING ENTERED INTO AN AGREEMENT WITH THE OTHER OPERATORS ON A COMMON ROUTE, AS CONTEMPLATED BY SECTION 88 (2) (B) OF ACT 22 OF 2000, PICKING UP OR SETTING DOWN OF PASSENGERS ON SUCH ROUTE IS NOT PERMITTED. A COPY OF SUCH AGREEMENT MUST BE SUPPLIED TO THE BOARD.

6. AT RANKS, WHETHER ON-STREET OR OFF-STREET, ONLY THE TAXIS THAT CAN BE ACCOMMODATED IN THE DEMARCATED AREA MAY OCCUPY THE RANK, EXCESS VEHICLES MUST HOLD ELSEWHERE AT DESIGNATED HOLDING ARREARS.

7. RANK PERMITS OR LETTERS OF AUTHORITY MUST BE PRODUCED WHEN UPLIFTING, IN RESPECT OF ALL RANKS IN MUNICIPAL ARREARS, IN PARTICULAR MAJOR TOWNS AND CITIES AND IN PARTICULAR IN RESPECT OF INTER-PROVINCIAL DESTINATIONS.

8. THE VEHICLE MUST BE COVERED BY MOTOR VEHICLE INSURANCE AS WELL AS PERSONAL LIABILITY INSURANCE.

9. THE ALLOCATION OF ANY ROUTE OR PORTION OF HE ROUTE IS SUBJECT TO THE CONDITION THAT HAS BEEN APPROVED AND ALLOCATED IN GOOD FAITH AND SUCH ROUTE WILL BE INVALID SHOULD IT TRANSPIRE THAT THE ROUTE OR PORTION THEREOF WILL, OR HAS CAUSED CONFLICT DUE TO IT HAVING BEEN APPROVED BASED ON INCORRECT OR FALSE INFORMATION SUPPLIED TO THE BOARD, OR AS A RESULT OF AN ERROR. IN SUCH INSTANCE THE OPERATING LICENCE MUST BE RETURNED TO THE BOARD FOR CORRECTION.

- **12.2** FROM GRACE SUB RANK, INTO AND ALONG P54, INTO R34, RIGHT INTO P251 AND PROCEED TO NZIMANDE MINE AND RETURN.
- **12.3** FROM GRACE SUB RANK, INTO AND ALONG P54, INTO R34, RIGHT INTO P251 AND PROCEED TO NZIMANDE MINE AND RETURN.
- 12.4 FROM NQUTHU TAXI RANK INTO AND ALONG R68 TO BABANANGO, RIGHT INTO R34,PASSING THROUGH MELMOTH, RIGHT INTO R66 PASSING THROUGH ESHOWE, PROCEED ALONG R66,RIGHT INTO R102 TO NGINGINDLOVU AND PROCEED TO STANGER ALONG R102,PASSING THROUGH STANGER AND TO N2,RIGHT INTO R1020/N2 AND PROCEED DIRECT TO DURBAN INTO R102 INTO UMNGENI ROAD (R102) SETTING DOWN AT DURBAN STATION AND PROCEED ALONG UMNGENI ROAD INTO SOLDIERS WAY, RIGHT INTO LEOPOLD STREET, LEFT INTO MARKET STREET,RIGHT INTO SMITH STREET,RIGHT INTO WARWICK AVENUE, INTO UNIVERSITY AVENUE TAXI RANK AND RETURN ALONG WARWICK AVENUE, RIGHT INTO ALICE STREET, LEFT INTO ALBERT STREET,RIGHT INTO UMNGENI ROAD AND RETURN TO NQUTHU ALONG THE FORWARD ROUTE IN REVERSE.
- 12.5 FROM NQUTHU TO EMONDLO TAXI RANK ALONG P54, TURN OFF AT MASONDO CROSSING WHICH BECOMES R9 PICKING UP AND DROPPING OFF EN ROUTE AND RETURN ALONG THE FORWARD ROUTE IN REVERSE.



LGKZNG06-2017-MAY

REGION: ALL

12.6	FROM NQUTHU INTO AND ALONG P54,TURN OFF AT MASONDO CROSSING WHICH BECOMES R9,PROCEED ALONG MONDLO/GOBINSIMBI WHICH BECOMES R14 AND PROCEED TO JUNCTION OF VRYHEID AND MELMOTH ROADS WHICH BECOMES R43 AND PROCEED TO UTRECHT STREET IN VRYHEID.AT THE FIRST ROBOT, TURN RIGHT AND SHORT LEFT VRYHEID TAXI RANK AND RETURN ALONG THE FORWARD ROUTE IN REVERSE.
12.7	FROM NQUTHU TAXI RANK INTO AND ALONG R68 TO FORT LOUIS,INTO AND ALONG P50-3 STRAIGHT TO NKANDLA TAXI RANK AND RETURN ALONG THE FORWARD ROUTE IN REVERSE.
12.8	FROM NQUTHU TAXI RANK R66 PROCEED TO MNYANDU CROSSING TURN LEFT TO R33/R68 BYPASS DUNDEE ALONG VICTORIA STREET, INTO KAREL LANDMAN, JOINING R68, RIGHT INTO AND LONG N11, BY PASS NEWCASTLE AND PROCEEDING THROUGH VOLKRUST ALONG JOUBERT STREET INTO DAN PIENAAR STREET (R543) INTO AND ALONG R23 TO STANDERTON, PASSING THROUGH STANDERTON, ALONG BOTHA STREET, LOMBARD STREET, KROG STREET INTO R23 BY PASSING GREYLINGSTAD AND BALFOUR TOWARDS HEIDELBERG, TURN RIGHT INTO N3, PROCEED DIRECT INTO VOSLOORUS TAXI RANK AND PROCEED INTO AND ALONG N17 TO GERMISTON TAXI RANK, OFF LOADING ONLY AND PROCEED DIRECT TO M2 INTO AND ALONG N12, PEASE ROAD INTO BARA CITY TAXI RANK AND RETURN INTO NQUTHU ALONG THE FORWARD ROUTE IN REVERSE.
12.9	FROM NQUTU TAXI RANK INTO R34 TO BLOODRIVER, BYPASSING UTRECHT,RIGHT INTO N11 AND PROCEED AS IN ROUTE 1 ABOVE.
12.10	FROM NQUTHU TAXI RANK ALONG THE SAME ROUTE AS IN 3ABOVE,UP TO NKWALINI ALONG R66 AT KWALINI TURN LEFT INTO AND ALONG R34,WHICH BECOMES MAIN ROAD AND PROCEED DIRECT TO EMPANGENI TAXI RANK AND RETURN THE FORWARD ROUTE IN REVERSE.
12.11	FROM NQUTHU TAXI RANK, INTO P36/2 INTO R68,LEFT INTO R33 INTO VICTORIA STREET, RIGHT INTO SMITH STREET INTO DUNDEE TAXI RANK AND RETURN TO NQUTHU ALONG THE FORWARD ROUTE IN REVERSE.
12.12	FROM NQUTHU TAXI RANK TO NONDWENI TAXI RANK ALONG MAIN ROAD (P36-2 AND RETURN ALONG THE FORWARD ROUTE IN REVERSE.(PICKING UP AND SETTING DOWN PASSENGERS EN ROUTE.
12.13	FROM NONDWENI INTO ALONG P63-2,LEFT INTO R48(P59-4) AND PROCEED TO MONDLO - VRYHEID ROAD CROSSING WHICH IS R17, TURN LEFT INTO R34 AND PROCEED INTO AND ALONG EAST STREET,LEFT INTO CHURCH STREET AND TURN LEFT INTO VRYHEID TAXI RANK AND RETURN ALONG FORWARD ROUTE IN RESERVE.
12.14	FROM NOUTHU TAXI RANK TO ULUNDI TAXI RANK PROCEED ALONG R68 TO BABANANGO ALONG R68,TURN LEFT TO GRAVEL ROAD P432 DOWN TO A T-JUNCTION FROM VRYHEID TO MELMOTH (R34) RIGHT INTO AND R34,LEFT INTO AND ALONG R66 INTO ULUNDI TAXI RANK AND RETURN WITH SOME PASSENGERS ALONG THE FORWARD ROUTE IN RESERVE.
12.15	FROM NQUTHU TAXI RANK,INTO AND ALONG P36/1 (R68),LEFT INTO R33 TO DUNDEE,PASSING THROUGH DUNDEE ALONG VICTORIA STREET,INTO KAREL LANDMAN STREET,JOINING R68 AND PROCEED ALONG R68,BYPASSING GLENCOE.LEFT INTO ALONG N11-2 TO LADYSMITH.AT THE FIRST ROBOT,TURN LEFT INTO ILLING ROAD,AND PROCEEDS TO ILLING ROAD TAXI RANK AND RETURN ALONG THE FORWARDS ROUTE IN REVERSE
12.16	FROM KWAMBATHA TRADING STORE INTO AND ALONG D1347, RIGHT INTO P54 AND PROCEED TO NQUTHU TAXI RANK AND RETURN ALONG THE FORWARD ROUTE IN REVERSE.
12.17	FROM AUGUSTINE'S SCHOOL INTO AND ALONG D1361,RIGHT INTO R68 AND PROCEED TO NQUTHU TAXI RANK AND RETURN ALONG THE FORWARD ROUTE IN RESERVE.
12.18	FROM SILUTSHANA SUB RANK INTO AND ALONG R68 TO NQUTHU TAXI RANK AND RETURN ALONG THE FORWARD ROUTE IN RESERVE
12.19	FROM HLATHI DAM SUB RANK INTO AND ALONG R68 TO NQUTHU TAXI RANK AND RETURN ALONG THE FORWARD ROUTE IN RESERVE.
12.20	FROM ISANDLWANA SUB RANK INTO AND ALONG P58,TURN LEFT INTO R68 AND PROCEED TO NQUTHU TAXI RANK AND RETURN ALONG THE FORWARD ROUTE IN REVERSE.
12.21	FROM NCEPHENI SUB TAXI RANK INTO AND ALONG P58,TURN INTO R68 AND PROCEED TO NQUTHU TAXI RANK AND RETURN ALONG THE FORWARD ROUTE IN RESERVE.
12.22	FROM MABULULWANE SUB TAXI RANK INTO AND ALONG D1297 INTO R68 AND PROCEED TO NQUTHU TAXI RANK AND RETURN.
12.23	FROM HLAZAKAZI SUB TAXI RANK INTO AND ALONG D1362, INTO R68 AND PROCEED TO NQUTHU TAXI RANK AND RETURN.
12.24	FROM MBOKODWE TO NQUTHU INTO AND ALONG L1992, INTO R68 PROCEED TO NQUTHU TAXI RANK AND RETURN.



LGKZNG06-2017-MAY

REGION: ALL

12.25	FROM GRACE SUB RANK INTO AND ALONG P53 TO NQUTHU TAXI RANK AND RETURN.
12.26	FROM GRACE SUB RANK TO MONDLO ALONG P411 AND RETURN.
12.27	FROM GRACE SUB RANK TO DUNDEE, INTO AND ALONG P54, LEFT INTO AND ALONG P34-2, INTO P33 INTO VICTORIA STREET, RIGHT INTO SMITH STREET, INTO THE DUNDEE TAXI RANK AND RETURN.
12.28	FROM GRACE SUB RANK TO VRYHEID, INTO AND ALONG P54, RIGHT INTO AND ALONG P34-2, INTO KERK -CHURCH STREET, TO THE VRYHEID TAXI RANK AND RETURN,
12.29	FROM GRACE SUB RANK TO KINGSLEY, INTO AND ALONG P54 TO BLOODRIVER, LEFT INTO P34-2, INTO P33, LEFT INTO KINGSLEY, INTO AN APPROVED TAXI RANK AND RETURN.
12.30	FROM GRACE SUB TAXI RANK, INTO AND ALONG P54, INTO R34 (P41), AND PROCEED TO UTRECHT, LEFT INTO UTRECHT TAXI RANK AND RETURN.



LGKZNG06-2017-MAY

REGION: ALL

1) Application Number: APP0088740

3) Applicant: BB MTSHALI ID NO. 6803230733082

Association: NDWEDWE & DISTRICT TAXI OWNERS

ASSOC.

5) Existing Licence Holder: BN NXUMALO

7) Type of application: NORMAL TRANSFER

ID NO. 5910275304082

2) Gazette Number: LGKZNG06-2017-MAY

4) Applicant Address: PRIVATE BAG X 63921 DAWN CREST 4345

6) Existing Licence Holder Address:

907 MSAYAZAFE MNYAMA ROAD INANDA KWA-ZULU NATAL 4310

8) Operating Licence Number:

LGKZN1403000238

10) 1 X 13 (SEATED) + 0 (STANDING)

9) Vehicle Type: MINIBUS11) Region: GREATER NORTH

12.1 FROM ANY OF THE ABOVE POINTS OF ORIGIN (1.1 TO 1.14) TO ROAD P100, RIGHT INTO M27, LEFT INTO MR93/M25, ALONG M25 (KWAMASHU HIGHWAY)-2.1 INTO NORTH COAST ROAD (R102), PASS CANNAUGHT BRIDGE, INTO UMGENI ROAD, RIGHT INTO LEOPOLD STREET, RIGHT INTO WARWICKAVENUE, LEFT INTO ETNA LANE AND PROCEED TO RANK NO. 420 IN ETNA LANE.2.2 INTO NORTH COAST ROAD (R102), PASS CANNAUGHT BRIDGE, INTO UMNGENI ROAD, RIGHT INTO SOLDIERS' WAY, RIGHT INTO QUEEN STREET, RIGHT INTO FIELD STREET AND PROCEED TO RANK NO. 850F FIELD STREET.2.3 INTO NORTH COAST (R102), PASS CANNAUGHT BRIDGE, INTO UMNGENI ROAD, INTO SOLDIERS' WAY, RIGHT INTO QUEEN STREET, RIGHT INTO FIELD STREET, PROCEED TO RANK 85 ON FIELD STREET, CONTINUE ALONG FIELD STREET, LEFT INTO LEOPOLD STREET, RIGHT INTO WARWICK AVENUE, LEFT INTO ETNA LANE AND PROCEED TO RANK NO. 420 ON ETNA LANE.

FROM MTSHEBHENI OR MANYASENI TRANSIT RANKS, TO ROAD P100,RIGHT INTO M27, LEFT INTO MR93/M25, (KWAMASHU HIGHWAY),ALONG M25, LEFT INTO INDUSTRIAL PARK ROAD/BESTER'S OFF RAMP, DROPPING OFF PASSENGERS, PROCEED TO JOIN M25, ALONGM25, LEFT INTO MALANDELA ROAD OFF-RAMP TO DROP OFF PASSENGERS, PROCEED TO JOIN M25, ALONG M25, RIGHT INTO THEN2, ALONG EH N2, LEFT INTO AN ON-RAMP TO THE N3, PROCEED TO JOIN THE N3, ALONG EH N3, INTO OLD DUTCH ROAD, INTO ALICE STREET, RIGHT INTO MARKET ROAD, RIGHT INTO LEOPOLD STREET, RIGHT INTO WARWICK AVENUE, LEFT INTO ETNA LANE AND PROCEED TO RANK NO. 420 ON FTNA I ANF

3.2 ALICE STREET, RIGHT INTO SOLDIERS' WAY, RIGHT INTO QUEEN STREET, RIGHT INTO FIELD STREET, AND PROCEED TO RANK 85 ON FIELD STREET.
CONDITIONS:

ON FORWARD JOURNEY, PASSENGERS TO BE PICKED UP AND DROPPED OFF FROM THE POINT OF ORIGIN AND ALONG P100 UNTIL HHLOLOHHOLO IS REACHED, THEREAFTER ONLY SETTING DOWN OF PASSENGERS ALONG THE REMAINDER OF THE ROUTE, (M27, M25 R102) UNTIL REACHING THE DESTINATION RANK ON THE RETURN TRIP NO PASSENGERS MAY BE SET DOWN UNTIL REACHING HHLOLOHHOLO.



LGKZNG06-2017-MAY

REGION: ALL

12.3 DURBAN TO MTSHEBHENI AND MANYASENI

FROM RANK 85 ON FIELD STREET, INTO ALBERT STREET, INTO UMGENI ROAD, INTO NORTH COAST ROAD, INTO KWAMASHU HIGHWAY (M25), INTO MR93, RIGHT INTO M27 PASS EMTSHEBHENI POLICE STATION, LEFT INTO ROAD P100 AND PROCEED TO ANY OF DESTINATION POINTS (1.1 TO 1.14) ABOVE.

FROM RANK 85 ON FIELD STREET, LEFT INTO LEOPOLD STREET, INTO CANONGATE ROAD, INTO THE WESTERN FREEWAY (N3), RIGHT AT SPAGHETTI JUNCTION, INTO THE N2, ALONG THE N2, LEFT INTO KWA MASHU HIGHWAY (M25) OFF RAMP, ALONG THE M25, INTO THE M93, RIGHT INTO M27, PASS EMTSHEBHENI POLICE STATION, LEFT INTO P100 AND PROCEED TO ANY DESTINATION POINTS (1.1 TO 1.14) ABOVE

FROM RANK 420 ON ETNA LANE, LEFT INTO WARWICK AVENUE, RIGHT INTO ALICE STREET, RIGHT INTO MARKET ROAD, RIGHT INTO LEOPOLD STREET, INTO CANONGATE ROAD, INTO THE WESTERN FREEWAY (N3), RIGHT AT SPAGHETTI JUNCTION, INTO THE N2, ALONG THE N2, LEFT INTO KWAMASHU HIGHWAY (M25) OFF-RAMP, ALONG THE M25, INTO MR93, RIGHT INTO M27 PASS EMTSHEBHENI POLICE STATION, LEFT INTO ROAD P100 AND PROCEED TO ANY OF THE DESTINATION POINTS (1.1 TO 1.14 ABOVE.

CONDITIONS:ON RETURN JOURNEY

NO PASSENGERS TO BE SET DOWN ALONG THE ROUTE UNTIL HLOLOHHOLO, BUT PASSENGERS CAN BE PICKED UP ALONG THE ROUTE (R102, M25, M27, P100) UNTIL REACHING HHOLOHHOLO.

- 12.4 1. FROM NDWENDWE AND DISTRICT TO EMTSHEBHENI (INANDA SAP) AND RETURN TO DURBAN
 - 1.1 ENYONI: FROM ENYONI D1613 TO JUNCTION OF P100, P100 TO MTSHEBHENI AND RETURN
 - 1.2 EZIMPONDWENI: ROAD P716 JUNCTION WITH P100 TO MTSHEBHENI AND RETURN
 - 1.3 GAWULA: ROAD D1543, NGONWENI, P100 TO MTSHEBHENI AND RETURN
 - 1.4 KWAGOQA/MSILILI: FROM KWAGOQO D869 TO EZIMPONDWENI ON ROAD P716 TO P100, A LONG ROAD P100 TO MTSHEBHENI AND RETURN
 - 1.5 KWASEME: FROM KWASEME, ROAD D1608 TO ROAD P100, A LONG ROAD P100 TO MTSHEBHENI AND RETURN
 - 1.6 MZINYATHI: FROM KWASEME ROAD D1608 TO MZINYATHI AND RETURN
 - 1.7 MAKHULUSENI: FROM MAKHULUSENI, UNNAMED ROAD, OR, D1514 TO MKHUZE TO ROAD P715 INTO ROAD P100 TO MTSHEBHENI AND RETURN
 - 1.8 MANTOBELO: FROM MANTOBELO ROAD 1538 INTO ROADP715 TO ROAD P100, A LONG ROAD P100 TO MTSHEBHENI AND RETURN
 - 1.9 MEME: FROM MEME, UNKNOWN ROAD BECOMING ROAD P1510, ALONG P1510 PASS TAFAMASI TO ITS JUNCTION WITH ROAD P100, ALONG P100, ALONG P100 TO MTSHEBHENI AND RETURN
 - 1.10 NDWENDWE: FROM NDWEDWE, ROAD P715 TO ITS JUNCTION WITH ROAD P100, ALONG P100 TO MTSHEBHENI AND RETURN
 - 1.11 NGOZA: FROM NGOZA TO MTATA ON UNNAMED ROAD, RETURN TO ROAD D870, P100, ALONG TO MTSHEBHENI AND RETURN
 - 1.12 NJOBOYINYE: FROM NJOBOYINYE ON ROAD P102, BECOMING ROAD P100, INTO ROAD D1604, BECOMING ROAD D1510, TAFAMASI, BECOMING ROAD P100, A LONG ROAD P100 TO MTSHEBHENI AND RETURN
 - 1.13 SIMAMANE: FROM SIMAMANE ON ROAD D1513 VIA MANGANGENI ON ROAD D1513 BECOMING ROAD P715 INTO ROAD P100, A LONG ROAD P100 TO MTSHEBHENI AND RETURN
 - 1.14 KHUSANEA3827 IS FROM D870 TO KHUSANE AND THEN JOINING D1606 AT PHAPHAMA AND CARRIES ON TO P100 AT MANYASENI AND RETURN.



LGKZNG06-2017-MAY

REGION: ALL

12.5 DURBAN TO MTSHEBHENI AND MANYASENI (1.1 TO 1.14).

4.1 FROM RANK 85 FIELD STREET, INTO ALBERT STREET, UMGENI ROAD, INTO NORTH COAST ROAD, INTO KWAMASHU HIGHWAY 9M25), INTO MR93, RIGHT INTO M27 PASS EMTSHEBHENI POLICE STATION, LEFT INTO ROAD P100 AND PROCEED TO ANY OF DESTINATION POINTS (1.1 TO 1.14) ABOVE.

4.2 FROM RANK 85 ON FIELD STREET, LEFT INTO LEOPOLD STREET, INTO CANONGATE ROAD, INTO THE WESTERN FREEWAY (N3), RIGHT AT SPAGHETTI JUNCTION, INTO THE N2, ALONG THE N2, INTO M27, PASS EMTSHEBHENI POLICE STATION, LEFT INTO P100 AND PROCEED TO ANY DESTINATION POINTS (1.1 TO 1.14) ABOVE.

CONDITIONS 1:

ON RETURN JOURNEY NO PASSENGERS TO BE SET DOWN ALONG THE ROUTE UNTIL HHOLOHHOLO, BUT PASSENGERS CAN BE PICKED UP ALONG THE ROUTE (R102, M25, M27, P100) UNTIL REACHING HHOLOHHOLO)

CONDITIONS 2:

- 1. PASSENGERS MAY BE PICKED UP AND/OR SET DOWN ONLY AT DESIGNATED TAXI RANK OR TAXI STOP, WHICH SHALL EXCLUDE BUS STOPS.
- 2. ON THE IN BOUND TRIP DURBAN, NO PASSENGERS MAY BE PICKED UP EN ROUTE FROM ENTERING HHOLOHHOLO, UNTIL REACHING ETNA LANE OR FIELD STREET TAXI RANK.
- 3. ON THE RETURN TRIP TO NDWEDWE, NO PASSENGERS MAY BE SET DOWN UNTIL REACHING HHOLOHHOLO.
- 4. ENTRY OR RANKING ON PRIVATE PROPERTY IS NOT PERMITTED WITHOUT WRITTEN PERMISSION ON THE LANDLORD, A COPY OF WHICH MUST BE SUPPLIED ON THE BOARD.
- 5. WITHOUT HAVING ENTERED INTO AN AGREEEMENT WITH OTHER OPERATORS ON A COMMON ROUTE, AS CONTEMPLATED BY SECTION 88(2)(B) OF ACT 22 OF 2000, THE PICKING UP OR SETTING DOWN OF PASSENGERS ON SUCH ROUTE IS NOT PERMITTED. A COPY OF SUCH AGREEMENT MUST BE SUPPLIED TO THE BOARD.
- 6. AT RANKS, WHETHER ON-STREET OR OFF-STREET, ONLY THE TAXIS THAT CAN BE ACCOMODATED IN THE DEMARCATED AREA MAY OCCUPY THE RANK, EXCESS VEHICLES MUST HOLD ELSWHERE AT DESIGNATED AREAS

12.6 NDWEDWE AND DISTRICT TAXI ASSOCIATION.

ROUTE 1

FROM NDWEDWE AND DISTRICT TO EMTSHEBENI (INANDA SAP) AND RETURN OR TO DURBAN

- 1.1. ENYONI: FROM ENYONI D1613 TO JUNCTION OF P100, P100 TO EMTSHEBHENI AND RETURN
- 1.2. EZIMPONDWENI: ROAD P716 JUNCTION WITH P100, A LONG P100 TO MTSHEBHENI; AND RETURN.
- 1.3. GAWULA: ROAD D1543, NGONWENI, P100 TO MTSHEBHENI; AND RETURN.
- 1.4. KWAGOQO / MSILILI: FROM KWAGOQO D869 TO EZIMPONDWENI ON ROAD P716, ROAD P716 TO P100, A LONG ROAD P100 TO MTSHEBHENI AND RETURN
- 1.5. KWASEME: FROM KWASEME, ROAD D1608 TO ROAD P100, A LONG ROAD P100 TO MTSHEBHENI; AND RETURN.
- 1.6. MZINYATHI: FROM KWASEME ROAD D1608 TO MZINYATHI AND RETURN;
- 1.7. MAKHULUSENI: FROM MAKHULUSENI, UNNAMED ROAD, OR, D1514 TO MKHUKUZE TO ROAD P715 INTO ROAD P100 TO MTSHEBHENI: AND RETURN.
- 1.8. MANTOBELO: FROM MANTOBELO ROAD 1538 INTO ROAD P715 TO ROAD P100, A LONG ROAD P100 TO MTSHEBHENI; AND RETURN.
- 1.9. MEME: FROM MEME, UNKNOWN ROAD BECOMING ROAD P1510, A LONG P1510 PASS TAFAMASI TO ITS JUNCTION WITH ROAD P100, A LONG P100 TO MTSHEBHENI; AND RETURN.
- 1.10.NDWEDWE: FROM NDWEDWE, ROAD P715 TO ITS JUNCTION WITH ROAD P100, A LONG P100 TO MTSHEBHENI; AND RETURN.
- 1.11. NGOZA: FROM NGOZA TO MATATA ON UNNAMED ROAD, RETURN TO ROAD D870, P100, A LONG TO MTSHEBHENI AND RETURN
- 1.12. NJOBOYINYE: FROM NJOBOYINYE ON ROAD P102, BECOMING ROAD P100, INTO ROAD D1604, BECOMING ROAD D1510, TAFAMASI, BECOMING ROAD P100, A LONG ROAD P100 TO MTSHEBHENI; AND RETURN
- 1.13. SIMAMANE: FROM SIMAMANE ON ROAD D1513 VIA MANGANGENI ON ROAD D1513 BECOMING ROAD P715 INTO ROAD P100, A LONG ROAD P100 TO MTSHEBHENI AND RETURN.
- 1.14. KHUSANE: A3827 IS FROM D870 TO KHUSANE AND THEN JOINING D1606 AT PHAPHAMA AND CARRIES ON TO P100 AT MANYASENI AND RETURN.



LGKZNG06-2017-MAY

REGION: ALL

12.7 2. FROM TRANSIT RANK (1.1 TO 1.14) AT MTSHEBHENI AND MANYASENI TO DURBAN (FORWARD JOURNEY)

FROM ANY OF THE ABOVE POINTS OF ORIGIN (1.1 TO 1.14), TO ROAD P100, RIGHT INTO M27, LEFT INTO MR93/M25, ALONG M25 (KWA MASHUA HIGHWAY) -

2.1. INTO NORTH COAST ROAD (R102), PASS CANNAUGHT BRIDGE, INTO UMGENI ROAD, RIGHT INTO LEOPOLD STREET, RIGHT INTO WARWICK AVENUE, LEFT INTO ETNA LANE AND PROCEED TO RANK NO. 420 IN ETNA LANE.

2.2. INTO NORTH COAST ROAD (R102), PASS CANNAUGHT BRIDGE, INTO UMGENI ROAD, RIGHT INTO SOLDIERS' WAY, RIGHT INTO QUEEN STREET, RIGHT INTO FIELD STREET AND PROCEED TO RANK NO. 85 ON FIELD STREET.

2.3. INTO NORTH COAST (R102), PASS CANNAUGHT BRIDGE, INTO UMGENI ROAD, INTO SOLDIERS' WAY, RIGHT INTO QUEEN STREET, RIGHT IN FIELD STREET, PROCEED TO RANK 85 ON FIELD STREET, CONTINUE ALONG FIELD STREET, LEFT INTO LEOPOLD STREET, RIGHT INTO WARWICK AVENUE, LEFT INTO ETNA LANE AND PROCEED TO RANK NO. 420 ON ETNA LANE.



LGKZNG06-2017-MAY

REGION: ALL

1) Application Number: APP0088744

Applicant: MA THUNGO **ID NO.** 6205195354088

Association: WAAIHOEK TAXI ASSOCIATION

5) Existing Licence Holder: NOT APPLICABLE ID NO. NOT APPLICABLE

7) Type of application: NEW OPERATING LICENCE

9) Vehicle Type: MINIBUS11) Region: UTHUKELA

2) Gazette Number: LGKZNG06-2017-MAY

4) Applicant Address: P.O. BOX 9950 LADYSMITH KWAZULU-NATAL 3370

6) Existing Licence Holder Address: NOT APPLICABLE

B) Operating Licence Number: NOTAVAILABLE

10) 1 X 13 (SEATED) + 0 (STANDING)

12.1 UITVAL TO LADYSMITH.

FROM UITVAL TAXI RANK, ESAMBENENI, P361 KWAHLATHINI 1&2, THOLENI, SLANFORD DOUGLAS, MAHWENI HIGH SCHOOL, EZIHLABATHINI, TURN LEFT TO HELPMEKAAR ROAD, SGWEJE SECONDARY SCHOOL, BACK TO HELPMEKAAR ROAD TURN LEFT TO SOMSHOEK VAALKOP, SPANDIKRONI, BACK TO HELPMEKAAR ROAD TO EKUVUKENI TO WAAIHOEK NOQHAZA, FITTY PARK, BACK TO HELMEKAAR ROAD, JOIN N11, STRAIGHT TO CRAWSHAW STREET, TO LYLLE STREET TURN LEFT TO PLAZA TAXI RANK (DROP OFF), BACK LYLLE STREET TO ILLING ROAD TAXI RANK AND RETURN.

ALTERNATIVE: FROM UITVAL TAXI RANK, ESAMBANENI P361, DOUGLAS MAWENI HIGH SCHOOL, EZIHLABATHINI, TURN LEFT TO HELPMEKAAR ROAD, SGWEJE SECONDARY SCHOOL BACK TO HELPMEKAAR ROAD, TURN LEFT TO SOMSHOEK, SPANDITHON, BACK TO HELPMEKAAR ROAD, TO EKUNUKENI, TO WAAIHOEK NOQHAZA, FITTY PARK, BACK TO HELPMEKAAR ROAD, STEDVILLE (DROP OFF), STRAIGHT TO CRAWSHAW STREET TO LYLLE STREET AND TURN TO PLAZA TAXI RANK (DROP OFF ONLY) BACK TO LYLLE STREET TO ILLINGS ROAD TACXI RANK AND RETURN.

- 12.2 EKUVUKENI TO LADYSMITH:FROM EKUVUKENI , TO WAAIHOEK , NOQHAZA, FITTY PARK TO HELPMEKAAR ROAD , STRAIGHT TO CRAWSHAW STREET TO LYLLE STREET, TURN LEFT TO PLAZA RANK (DROP OFF), AND BACK TO LYLLE STREET, TO ILLING STREET TAXI RANK AND RETURN ALONG THE SAME ROLITE
- 12.3 WAAIHOEK TO LADYSMITH.

FROM WAAIHOEK NOQHAZA, TO HELPMEKAAR ROAD N11, CRAWSHAW, LYLLE STREET, TURN TO PLAZA TAXI RANK (DROP OFF ONLY), BACK TO LYLLE STREET, TO ILLING ROAD TAXI RANK AND RETURN ALONG THE SAME ROUTE.

.ALTERNATIVE :FROM WAAIHOEK NOQHAZA, TO HELPMEKAAR, TO SHEPSTONE ROAD, TURN LEFT TO FAIRDOUGH STREET, TURN RIGHT TO HYDE STREET INTO C.F.C.C, BACK TO HYDE STREET AND FAIRDOUGH STREET, LEFT TO EGERTON STREET, RIGHT DIAMANA STREET, CONVENT STREET TURN RIGHT TO MURCHISON STREET, TURN LEFT TO ALEXANDRA STREET AND CROSS MURCHISON TO PORT ROAD, LEFT TO BATTERY STREET, TO HOSPITAL BACK TO ILLING ROAD TAXI RANK AND RETURN ALONG THE SAME ROUTE. (ONLY DROP OFF).



LGKZNG06-2017-MAY

REGION: ALL

Application Number: APP0088747

Applicant: PJ MADIBA ID NO. 6806056072089

Association: WILLOWFONTEIN TAXI ASSOCIATION

Gazette Number: LGKZNG06-2017-MAY 2)

4) **Applicant Address:** PRIVATE BAG X 321 PIFTERMARITZBURG **KWAZULU-NATAL**

5) Existing Licence Holder: NOT APPLICABLE

ID NO. NOT APPLICABLE

6) **Existing Licence Holder Address:**

NOT APPLICABLE

7) Type of application: NEW OPERATING LICENCE

Operating Licence Number: NOTAVAILABLE

Vehicle Type: MINIBUS

10) 1 X 13 (SEATED) + 0 (STANDING)

11) Region: UMGUNGUNDLOVU

KWANDLOVU 12.1

INBOUND

FROM (ORIGIN): WILLOWFONTEIN TAXI TERMINUS-WILLOWFONTEIN/Z356 (KPE0061)

TO (DESTINATION): SLATTER STREET TAXI TERMINAL (KPC0023)

ROUTE: WILLOWFONTEIN,N48,UNNAMED ROAD,UNNAMED ROADN48, WILLOWFONTEIN, F.J.SITHOLE. SUTHERLAND MOSES MABHIDA (EDENDALE), LANGALIBALELE, RETIEF, PIETERMARITZ SLATTER.

FROM (ORIGIN): SLATTER STREET TAXI TERMINAL (KPC0023)

TO (DESTINATION): WILLOWFONTEIN TAXI TERMINUS-WILLOWFONTEIN/Z356 (KPE0061)

ROÙTE: PIETERITZ, PINE, MOSES MABHIDA (EDENDALE, SUTHERLANS, F.J.SITHOLE, WILLWOFONTEIN.

ALTERNATIVE ROUTING: OUTBOUND

A: PIETERMARITZ, WEST STREET BUS/TAXI STATION, WEST, JABU NDLOVU (LOOP)MOSES MABHIDA (EDENDALE), SUTHERLAND, F.J.SITHOLE, WILLOWFONTEIN

B:PIETERMÁRIZ, WEST STREET BUS/TAXI STATION, WEST BURGER, MOSES MABHIDA (EDENDALE SUTHERLAND, F.J.SITHOLE WILLOWFONTEIN

C: PIETERMARITZ, WEST STREET BUS/TAXI STATION, WEST PRINCE ALFRED, CAMPSDRIFT, MOSES MABHIDA (EDENDALE) SUTHERLAND, F.J.SITHOLE, WILLOWFONTEIN RESTRICTIONS

ALONG WILLOWFONTEIN ROAD AND F.J. SITHOLE ROAD (FROM N10 TO SUNDERLAND ROAD), ONLY OFF-LOADING OF PASSENGERS IS PERMITTED. THE LOADING OF PASSENGERS ALONG THIS SECTION OF THE ROUTE IS NOT PERMITTED.

SPECIAL CONDITIONS: DISPUTES AGAINST WILLOWFONTEIN TAXI ASSOCIATION:NONE.



LGKZNG06-2017-MAY

REGION: ALL

12.2 INBOUND.

WILLOWFONTEIN TAXI TERMINUS / Z356 (KPE0061) TO SLATTER STREET.

FROM WILLOWFONTEIN TAXI TERMINUS N48, Z255,Z248, WILLOWFONTEIN, F.J.SITHOLE, SUNDERLAND, MOSES MABHIDA (EDENDALE), LANGALIBALELE (LONGMARKET, RETIEF, PIETERMARITZ, SLATTER STREET.

OUTBOUND.

FROM SLATTER STREET TAXI TERMINAL (KPC0023)ROUTE: PIETERMARITZ, PINE, MOSES MABHIDA (EDENDALE) SUTHERLAND, F.J.SITHOLE, WILLOWFONTEIN TAXI TERMINUS.

ALTERNATIVE ROUTING.

OUTBOUND.

A. PIETERMARITZ, WEST STREET BUS/TAXI STATION, WEST, JABU NDLOVU, WEST, JABU NDLOVU (LOOP), MOSES MABHIDA (EDENDALE) SUNDERLAND, F.J.SITHOLE, WILLOWFONTEIN, Z248, Z272, Z255, N48. WILLOWFONTEIN

B. PIETERMARITZ, WEST STREET BUS / TAXI STATION, WEST BURGER, MOSES MABHIDA (EDENDALE, SUTHERLAND, F.J. SITHOLE, WILLOWFONTEIN, Z248, Z272, Z255, N48,WILLOWFONTEIN.
C. PIETERMARITZ, WEST STREET BUS/TAXI STATION, WEST, PRINCE ALFRED, CAMPSDRIFT, MOSES MABHIDA (EDENDALE)SUTHERLAND, F.J.SITHOLE, WILLOWFONTEIN.

RESTRICTIONS:

ALONG WILLOWFONTEIN ROAD AND F.J. SITHOLE ROAD (FROM10H00 ON SUTHERLAND ROAD) ONLY OFF-LOADING OF PASSENGERS IS PERMITTED THE LOADING OF PASSENGERS ALONG THIS SECTION OF THE ROUTE IS NOT PERMITTED.

SPECIAL CONDITIONS: DISPUTES AGAINST WILLOWFONTEIN TAXI ASSOCIATION.

12.3 INBOUND:

FROM (ORIGIN): WILLOWFONTEIN TAXI TERMINUS - WILLOWFONTEIN/Z356 (KPE0061)
TO (DESTINATION): SLATTER STREET TAXI TERMINAL (KPC0023) ROUTE: Z356, Z371, Z381, V359, Z356, WILLOWFONTEIN, F.J.SITHOLE, SUTHERLAND, MOSES MABHIDA (EDENDALE), LANGALIBALELE (LONGMARKET), RETIEF, PIETERMARITZ, SLATTER

OUTBOUND:

FROM (ORIGIN): SLATTER STREET TAXI TERMINAL (KPC0023)

TO (DESTINATION): WILLOWFONTEIN TAXI TERMINUS - WILLOWFONTEIN/Z356 (KPE0061) ROUTE: PIETERMARITZ, PINE, MOSESE MABHIDA (EDENDALE), SUNDERLAND, F.J.SITHOLE WILLOWFONTEIN ALTERNATIVE ROUTING:

OUTBOUND

A: PIETERMARITZ, WEST, STREET BUS/ TAXI STATION, WEST, JABU NDLOVU (LOOP) MOSES MABHIDA (EDENDALE), SUTHERLAND, F.J.SITHOLE WILLOWFONTEIN

B: PIETERAMRITZ, WEST STREET BUS/ TAXI STATION, WEST BURGER, MOSES MABHIDA (EDENDALE), SUTHERLAND, F.J.SITHOLE, WILLOWFONTEIN

C: PIETERMARITZ, WEST STREET BUS/ TAXI STATION, WEST, PRINCE ALFRED, CAMPDRIFT, MOSES MABHIDA (EDENDALE)SUTHERLAND, F.J.SITHOLE, WILLOWFONTEIN

RESTRICTIONS: ALONG WILLOWFONTEIN ROAD AND F.J.SITHOLE ROAD (FROM N10 TO SUNTHERLAND ROAD) ONLY OFF-LOADING OF PASSENGERS IS PERMITTED. THE LOADING OF PASSENGERS ALONG THIS SECTION OF THE ROUTE IS NOT PERMITTED.



LGKZNG06-2017-MAY

REGION: ALL

12.4 INBOUND:

FROM (ORIGIN): WILLOWFONTEIN TAXI TERMINUS - WILLOWFONTEIN/ Z356 (KPE0061)
TO: (DESTINATION): SLATTER STREET TAXI TERMINAL (KPC0023) ROUTE: WILLOWFONTEIN, Z211
RETURN Z211, WILLOWFONTEIN, F.J.SITHOLE, SUTHERLAND, MOSES MABHIDA (EDENDALE),
LANGALIBALELE (LONGMAKERT), RETIEF, PIETERMARITZ, SLATTER.
OUTBOUND:

FROM (ORIGIN): SLATTER STREET TAXI TERMINAL (KPC0023)

TO (DESTINATION): WILLOWFONTEIN TAXI RANK TERMINUS - WILLOWFONTEIN/Z356 (KPE0061) ROUTE: PIETERMARITZ, PINE, MOSES MABHIDA (EDENDALE), SUTHERLAND, F.J. SITHOLE, WILLOWFONTEIN. ALTERNATIVE ROUTING:

OUTBOUND

A: PIETERMARITZ, WEST STREET BUS/TAXI STATION, WEST, JABU NDLOVU (LOOP), MOSES MABHIDA (EDENDALE), SUTHERLAND, F.J.SITHOLE, WILLOWFONTEIN.

B: PIETERMARITZ, WEST STREET BUS/TAXI STATION, WEST, BURGER, MOSES MABHIDA (EDENDALE), SUTHERLAND, F.J.SITHOLE, WILLOWFONTEIN.

C: PIETERMARITZ, WEST STREET BUS/TAXI STATION, WEST, PRINCE ALFRED, CAMPDRIFTT, MOSES MABHIDA (EDENDALE) SUTHERLAND F.J.SITHOLE,WILLOWFONTEIN.
RESTRICTIONS:

ALONG WILLOWFONTEIN ROAD AND F.J.SITHOLE AND F.J.SITHOLE ROAD (FROM N10 TO SUTHERLAND ROAD), ONLY OFF-LOADING OF PASSENGERS IS PERMITTED. THE LOADING OF PASSENGERS ALONG THIS SECTION OF THE ROUTE IS NOT PERMITTED.

12.5 1 INBOUND

FROM WILLOWFONTEIN TAXI TERMINUS / Z356 (KPE0061) TO SLATTER STREET TAXI TERMINAL (KPC0023).

FROM WILLOWFONTEIN, Z248, Z290 RETURN Z290, Z248,WILLOWFONTEIN F.J. SITHOLE, SUTHERLAND, MOSES MABHIDA (EDENDALE) LANGALIBALELE (LONGMARKET) RETIEF, PIETERMARITZ, SLATTER.

OUTBOUND.

FROM SLATTER STREET TAXI TERMINAL(KPC0023) TO WILLOWFONTEIN TAXI TERMINUS / Z356 (KPE0061).

FROM SLATTER STREET, PIETERMARITZ, PINE, MOSES MABHIDA (EDENDALE) SUTHERLAND, F.J. SITHOLE, WILLOWFONTEIN.

ALTERNATIVE ROUTING.

OUTBOUND.

A. PIETERMARITZ, WEST STREET BUS/TAXI STATION, WEST, JABU NDLOVU (LOOP) MOSES MABHIDA (EDENDALE), SUNDERLAND,F.J. SITHOLE, WILLOWFONTEIN

B. PIETERMARITZ, WEST STREET BUS/TAXI STATION, WEST, BURGER, MOSES MABHIDA (EDENDALE),S UTHERLAND, F.J. SITHOLE, WILLOWFONTEIN

C. PIETERMARITZ, WEST STREET BUS/TAXI STATION, WEST, PRINCE ALFRED, CAMPDRIFT, MOSES MABHIDA (EDENDALE) SUTHERLAND. F.J.SITHOLE, WILLOWFONTEIN.

RESTRICTIONS: ALONG WILLOWFONTEIN ROAD AND F.J. SITHOLE ROAD (FROM 10HOO ON SUTHERLAND ROAD), ONLY OFF LOADING OF PASSENGERS IS PERMITTED. THE LOADING OF PASSENGERS ALONG THIS SECTION OF THE ROUTE IS NOT PERMITTED. SPECIAL CONDITIONS: DISPUTES AGAINST WILLOWFONTEIN TAXI ASSOCIATION.

2)

4)

8)



GAZETTE

LGKZNG06-2017-MAY

REGION: ALL

Gazette Number: LGKZNG06-2017-MAY

1) Application Number: APP0088748

Applicant: LE KHUMALO ID NO. 5006040399083

Association: IMPENDLE TAXI ASSOCIATION

5) Existing Licence Holder: NOT APPLICABLE

ID NO. NOT APPLICABLE

6) Existing Licence Holder Address:

Operating Licence Number: LKNKZN0122197

NOT APPLICABLE

Applicant Address:

P O BOX 10

IMPENDLE KWA ZULU NATAL

3227

7) Type of application: NEW OPERATING LICENCE

11) Region: UMGUNGUNDLOVU

10) 1 X 15 (SEATED) + 0 (STANDING)

12.1 APPROVED ROUTES

9) Vehicle Type: MINIBUS

IMPENDLE TAXI ASSOCIATION

1.INGUGA TO PIETERMARITZBURG

Forward Route: From Sawongo,Inguga Location,operate along (A1884) up to KwaXaba Store from there proceed into (D1227) pass Inguga Primary School,Okhalweni then proceed to Ebhalekisi from Okhalweni turn right into (A1881) cross Equtshini River and then pass Equtshini Location cross Kwa-Ngivi River and then pass Kwa-K.Zulu then turn left into (D1226) then proceed till cross Equtshini Bridge then proceed into intersection of (D1226) and (D1227) at Ebhalekisi and then proceed pass KwaMhlakuvana then turn left into (D1228) leading to Ntshiyabantu and Senzo store to pick up and setting down then return along the same road till the itersection of (D1228) and (D1226) then turn left to rejoin (D1226) and then proceed into (A1880) leading to Shallfish to pick up and setting down and then return along the same road till turn left to rejoin (D1226) then proceed until turn left into (P127) at the intersection of (D1226)and (P127)then proceed till pass the following districts or locations:Epayipini and (D1234),Embaliyezwe Store,Kwa-Bhence,KwaQwebede,Brington,Sthunjwana,Mqabulagudu,Kwa-Khetha Bridge,Entokozweni,Willow and then turn left into (P130) and turn left into Mafahleni Street and then left into Impendle Taxi Rank to pick up and setting down.

From Impendle Taxi Rank, turn right into Mafahleni Street, then turn right into (P130), proceed till the intersection of (P130) and (P127), then proceed straight into (P127), pass kwa-Gomane, (D14), proceed till the intersection of (P127) and (R617) Bulwer Road, turn left into (R617) Bulwer Road, then proceed pass the following locations: Boston Caltex Service Station, Kwa-Gebhasi Store, Boston Farmers Exchange and Boston Police Station, turn right into (P7), Elandskop, Elandskop Road, pass the following locations: kwaSanti Clinic, Elandskop, Taylors Hall, kwa-Gezubuso, kwa-Vulisaka, Henly Dam, proceed into (M70), Edendale Road, Dambuza, Edendale Hospital, Plessislaer and Plessislaer Industrial, Masons Mill, Camps Drift, turn into Havelock Taxi Rank to drop off and then proceed into Pine Street, turn left into Havelock Street, turn left into Charch Street, to drop off passengers along the route, turn right into Chapel Street, left into (M70) Longmarket Street, proceed till turn left into Retief Street, turn left into Pietermaritz Street, proceed into Havelock Street, turn left into Havelock Taxi Rank to pick up

Return Route: From Havelock Taxi Rank, pick up , turn left into Havelock Street, turn left into Baverstock Street, turn left ito Railway Street, turn right into (M70), Edendale Road, then operate as per forward route all the way back to Impendle Taxi Rank

12.2 2. GOMANE TO PIETERMARITZBURG

Forward Route:

From Nhlabamkhosi – Gomane operate along (D1351), till proceed into (A1852), then cross the River, turn left into (D1224), proceed till turn right into (P127), then proceed straight into (P130), turn left into Mafahleni Street, turn left into Impendle Taxi Rank to pick up and drop off, turn right into Mafahleni Street, turn right into (P130), then proceed into (P127), then follow route (1) all the way to Pietermaritzburg

Return Route

From Havelock Taxi Rank operate as per route (1) all the way back to Impendle Taxi Rank and from Impendle Taxi Rank follow forward route all the way back to Nhlabamkhosi – Gomane



LGKZNG06-2017-MAY

REGION: ALL

12.3 3. INGUGA TO DURBAN

From Sawongo, Inguga Location operate as per route (1) all the way to Pietermaritzburg, turn right into (M50), Newport Drive from (M70) Edendale Road, the proceed into Ring Road, proceed to Murray Road, turn left into CB Downes Road, turn right into Market Road, proceed into (N3) Freeway (East Bound) and pass the following locations: Ashburton, Umlaas Road, Camperdown, Cato-Ridge, Peace valley, turn left into (M13) Freeway, proceed till pass Polo Pony, Hillcrest turn off, Gillits, Kloof, drop off passengers only, turn left into (M31) Old Main Road in Pinetown, drop off passengers only, turn right into Crompton Street, turn left to rejoin (M13) Freeway towards East then proceed left into (N3) Durban, proceed, pass Westville, Pavillion, Sherwood, turn left into (M13) Berea Road North to off-load only along the route, proceed into (M13), Old Dutch Road, offload passengers at Engen Service Station, turn right into Market

Road, turn right into Smith Street, left into Sydney Road, turn left into Moore Road, turn left into Rank (59B), in Durban

Return:

From Rank (59B) in Durban, turn left into Moore Road, turn right into Williams Road, turn right into Moore Road, turn right and proceed into Warwick Avenue, pass Market and turn left into Cannongate Road, proceed into (N3) Freeway (West Bound), pass Marrianhill Toll Plaza, follow forward route all the way back to Impendle Taxi Rank to Inguga Location

12.4 4. IMPENDLE AND DISTRICT TO BULWER (via Solokohlo) Forward Route

From Impendle Taxi Rank, turn right into Mafahleni Street, turn right into (P130), turn right into (P127), proceed, then operate as per route (29), cross Inzinga Bridge, turn left and proceed along (P127), till pass Umkhomazi Location, cross Umkhomazi Bridge, turn left into (P128), leading to Ingwe Municipality (Bulwer), pick up at Lower Makhuzeni , then return along the same road till turn left into (P127), proceed to pick up at Halfdeal, Upper – Makhuzeni, Brotheni, turn left into (P247) cross Umkhomazane River, pass D1356, then turn right to rejoin (P128), proceed to pick up at Solokohlo Location, along the route, turn left into (R617) Bulwer Road and proceed, turn right into unnamed Road leading to KwaHlanganani Clinic, drop off passengers only, return along the same road, turn left into (R617) Bulwer Road, proceed, turn left into Bulwer Taxi Rank

Return Route:

From Bulwer Taxi Rank, turn right into (R617) Bulwer Road, operate as per forward back to Impendle District and Impendle Taxi Rank (restricted from picking up between (P128) and (R617) Bulwer Road)

12.5

5. IMPENDLE TO BULWER (via New Four Cent)

Forward Route:

From Impendle Taxi Rank, turn right into Mafahleni Street, turn right into (P130), then operate as per route (1), turn right into (R617) Bulwer Road at New Four Cent, pass Ncwadi turn off, Kwa-Mbokodo, Kwa-Hlanganani, turn left into unnamed Road, leading to Kwa-Hlanganani Clinic, drop off only passengers, return along the same route, turn left to rejoin (R617) Bulwer Road, then proceed turn left into Bulwer Taxi Rank

Return Route

From Bulwer Taxi Rank, turn right into (R617) Bulwer Road and then operate as per forward route, back to Impendle Districts and Impendle Taxi Rank

(Restricted from picking up between (R617) Bulwer Road, Ncwadi turn off and Bulwer Taxi Rank, on forward route, but on the return route pick up all commuters intended to be conveyed to Impendle Taxi Rank and Impendle Districts). But passengers to be dropped off along the route, only at the Taxi Stops designated by the Municipality



LGKZNG06-2017-MAY

REGION: ALL

12.6 6. IMPENDLE AND DISTRICTS TO UNDERBERG

Forward Route

From Impendle Taxi Rank, turn right into Mafahleni Street, turn right into (R130),turn right into (P127), the operate as per route (29), till cross Inzinga Bridge, turn right and operate as per route (31) till pass (P247), Broteni Store, Bushside, Ngqiya, Mkhomazana, turn right into (P252), turn left into (P27), Then proceed into (P126) Sani Road, pass Himeville, turn left into (R617), turn left into Old Main Road, turn right into Old Main Road, turn right into Old Main Road Taxi Rank in Underberg

Alternative Route

From P127 at Imbaliyezwe, KwaMgodi, turn left into (D1225), leading to (Imbaliyezwein), turn left into (D1234), leading to Swamp, pick up and then return along the same road till turn left to rejoin (P127), then operate as per route (33) all the way to Underberg

Return Route

From Underberg Taxi Rank situated in Old Main Road, turn left into Old Main Road, proceed straight into (R617), turn right into P126 Sani Road, proceed s per forward route all the way back to Impendle Districts and Impendle Taxi Rank

12.7 7. INGUGA TO IMPENDLE

Forward Route

From Sawongo, Inguga Location, operate along (A1884) up to Kwa Xaba Store, from there proceed into (D1227), pass Inguga Primary School, Okhalweni, proceed to Ebhalekisi or from Okhalweni turn right into (A1881), cross Qutshini River, pass Qutshini Location, cross Kwa-Ngcivi River, pass Kwa K. Zuma, then turn left into (D1226), then proceed till cross Qutshini Bridge, proceed into intersection of (D1226 and D1227) at Ebhalekisi (Kwa-Mhlakuvana), then cross the River, turn left into D1228, leading to Ntshiyabantu (Senzo Store), then return aloong the same road till the intersection of (D1228) and D1226, turn left to rejoin D1226, proceed into A1880, Leading to Shallfish to pick up and drop off, then return along the same road, turn left to rejoin (D1226), then proceed, turn left into (P127), at the intersection of (D1226), and (P127), then proceed till passing the following districts or locations: Epayipini and D1234, Embaliyezwe Store, Kwa – bhenc-bhence, Kwa-Qwbede, Brington, S'thunjwana, MqabuLuguda Kwa- Khetha-Bridge, Entokozweni, Willow, turn left into (P130), turn left into Mafahleni Street, turn left into Impendle Taxi Rank, to pick up and drop off passengers

Return Route

From Impendle Taxi Rank, turn right into Mafahleni Street, turn right into (P130), turn right into (P127), then operate as per forward route back into (P127) and then operate as per forward route back to Inguga Location (No Irestriction forward and return route)

12.8 8. INZINGA TO IMPENDLE

Forward Route

Inzinga Location, Emzumbe operate along (A1886), then turn left into (A1897), turn right into (P129) at the intersection of (A1897, turn right into (P129), at the intersection of (A1891) and (P129), then proceed, turn left into (A1890), leading the Eskhaleni, proceed straight into (A1887), leading to Paninkukhu and Kwa-Nzama Store, proceed till turn right to rejoin (P129), then pass the following locations: EmaRomeni, Nxamalala Tribal Court, Nxamalala Clinic and Lagaju Secondary School, the proceed straight along (P129), till the intersection of (P129) and (P127), prior to cross Inzinga Bridge, then proceed straight into (P127) and then operate as per route (34) to Impendle Taxi Rank

Return Route

From Impendle Taxi Rank, turn right into Mafahleni Street, turn right into (P130), turn right into (P127), then operate as per forward route back to Izinga Location (No restriction on forward and return route)



LGKZNG06-2017-MAY

REGION: ALL

12.9 9. SWAMP TO IMPENDLE

Forward Route

From Swamp operate along (A1869), turn left into (D1234), then proceed straight along this road, turn right into (P127), or turn right into (P127), or turn right into (P127), leading to (Embaliyezwe – in), turn right into (P127), then operate as per route (34) all the way to Impendle Taxi Rank

Return Route

From Impendle Taxi Rank, turn right into Mafahleni Street, turn right into (P130), turn right into (P127), then operate as per forward route back to Swamp, (No restriction on forward and return route)

12.10 10. EKUKHANYENI TO IMPENDLE

Forward Route

From Ekukhanyeni Mission, operate along (D1221), turn right (P127), then operate as per route (34) to Impendle Taxi Rank

Return Route

From Impendle Taxi Rank, turn right into Mafahleni Street, turn right into (P130), turn right into (P127), then operate as per forward route back to Ekukhanyeni (No restriction on forward and return route)

12.11

11. COME & SEE TO IMPENDLE

Forward Route

From Come & See location, operate along (D1350), turn right into (P127), then operate as per route (34) to Impendle Taxi Rank

Return Route

From Impendle Taxi Rank, turn right into Mafahleni Street, turn right into (P130), turn right into (P127), then operate as per forward route back to Come and See (No restriction on forward and return route)

12.12 12. SMILO – BAR TO IMPENDLE

Forward Route

From Smilo – bar operate along (D14), turn right into (A1886), leading to Kwa-Phindangene, return along the same road till the intersection of (D14) and (A1886), turn right into (D14), leading to S'thunjwana, turn right into (P127), or at the intersection of (A1866) and (A1862), proceed, turn right into (P127), after Kwa-Khetha Bridge, operate as per route (34) to Impendle Taxi Rank

Return Route

From Impendle Taxi Rank, turn right into Mafahleni Street, turn right into (P130), turn right into (P127), then operate as per forward route back to Smilo – Bar (No restriction on forward and return route)

12.13 13 . GOMANE TO IMPENDLE

Forward Route

From Nhlabamkhosi – Gomane operate along (1351), till proceed into (A1852), then cross the River, turn left into (D1224), proceed till turn right into (P127), proceed straight into (P130), turn left into Mafahleni Street, turn elft into Impendle Taxi Rank to pick up and drop off

Return Route

From Impendle Taxi Rank, urn right into Mafahleni Street, proceed straight and cross (P130) into (D1351) then operate as per forward route back to Nhlabamkhosi – Gomane (No restriction on forward route)

12.14 14. NOVUKA TO IMPENDLE

Forward Route

From Novuka Location operate along (P131), turn right into (P130), proceed till turn right into Mafahleni Street, turn left into Impendle Taxi Rank to pick up and drop off passengers

Return Route

From Impendle Taxi Rank turn right into Mafahleni Street, turn left into (P130), then operate as per forward route back to Novuka Location (No restriction on forward and return route)



LGKZNG06-2017-MAY

REGION: ALL

12.15 15. STOFFELTON TO IMPENDLE

Forward Route

From Nkothweni, Thunzi, Stoffelton, operate along (D1357), pass the following locations: Clarence, Siminza Tribal Court then turn left into 9D3630, leading to Mhotloung, pick up and drop off passengers, return along the same route and proceed straight to Halfdeal, turn left into (P127), proceed till coss Umkhomazi Bridge, pass Umkhomazi Location, Nthebane, turn right and cross Inzinga Bridge then operate as per route to Impendle Taxi Rank

Return Route

From Impendle Taxi Rank, turn right into Mafahleni Street, turn right into (P130), turn right into (P127), then operate as per forward route back to Stoffelton (No restriction on forward and return route)

MUNICIPAL NOTICES • MUNISIPALE KENNISGEWINGS

MUNICIPAL NOTICE 55 OF 2017



PROVINCE OF KWAZULU-NATAL KZN 435

RESOLUTION ON LEVYING PROPERTY RATES IN TERMS OF SECTION 14 OF THE LOCAL GOVERNMENT: MUNICIPAL PROPERTY RATES ACT, 2004. (ACT NO. 6 of 2004).

Notice No. KZN435/16/17/012 BTO

Date 31 May 2017

MUNICIPAL NOTICE NO: SPCL400/31.05.17-1 of 2017

UMZIMKHULU MUNICIPALITY

RESOLUTION LEVYING PROPERTY RATES FOR THE FINANCIAL YEAR 1 JULY 2017 TO 30 JUNE 2018

Notice is hereby given in terms of section 14(1) and (2) of the Local Government: Municipal Property Rates Act, 2004; that the Council resolved by way of council resolution number *SPCL400/31.05.2017-1*, to levy the rates on property reflected in the schedule below with effect from 1 July 2017.

Category of property	Cent amount in the Rand
	determined for the relevant
	property category
Residential property	0.0088
Business and commercial property	0.0135
Industrial property	0.0022
Agricultural property	0.0022
Agricultural Smallholding property	0.0022
Communal land property	0.0021
Public service infrastructure	0.0021
State Owned property	0.0088
Place of worship	0.0088



PROVINCE OF KWAZULU-NATAL KZN 435

Full details of the Council resolution and rebates, reductions and exclusions specific to each category of owners of properties or owners of a specific category of properties as determined through criteria in the municipality's rates policy are available for inspection on the municipality's offices, website (www.umzimkhululm.gov.za) and all public libraries.

NAME: ZWELIPHANTSI SIKHOSANA DESIGNATION: MUNICIPAL MANAGER

UMZIMKHULU LOCAL MUNICIPALITY



CREDIT CONTROL AND DEBT COLLECTION BY-LAWS

FINAL

2017-2018

EFFECTIVE AS FROM 01 JULY 2017

CREDIT CONTROL AND DEBT COLLECTION BY-LAWS

PREAMBLE

Whereas Section 96(a) of the Local Government: Municipal System Act, No. 32 of 200, obliges the UMzimkhulu Municipality to collect all money that is due and payable to it, subject to the provisions of that Act and any other applicable legislation;

And whereas Section 96(b) of the System Act requires the UMLM to adopt, maintain and implement a credit control and debt collection policy, which is consistent with its rates and tariff policies and complies with the provisions of the Act;

And whereas Section 97(1) of the System Act stipulates what a credit control and debt collection policy must provide for;

Now therefore the following is adopted as the Credit Control and Debt Collection Policy of UMLM as set out hereunder.

1. DEFINITIONS

In this by-law, any word or expression to which a meaning has been assigned in the Local Government Municipal Systems Act,No. 32 of 2000, Municipal Finance Management Act 2003 (Act No 56 of 2003) and Municipal Property Rates Act, 2004(Act No 6 of 2004),shall bear the same meaning unless the context indicates otherwise.

'Municipality' means (name of the municipality);

'Municipal Systems Act' means the Local Government: Municipal Systems Act, 2000 (Act No 32 of 2000);

'Credit Control and Debt Collection Policy' means This policy shall apply only in respect of money due and payable to UMzimkhulu Municipality for; rates, fees, surcharges on fees, charges and tariffs in respect of the provision of refuse removal. Interest which has or will accrue in respect of any money due and payable or which will become due and payable to UMzimkhulu Local Municipality in regards to rates or services and collection charges.

2. OBJECTIVE

The objective of the by-law is to give effect to the implementation of the Credit Control and Debt Collection Policy as contemplated in the Local Government: Municipal System Act.

3. APPLICATION

This policy applies throughout the area of the Municipality.

The Council reserves the right to differentiate between different categories of consumers, debtors, services or service standards when applying the Policy.

The Council will on application of the credit control policy avoid discrimination as forbidden by the Constitution unless it is established that the discrimination is fair as allowed by the Constitution.

4. CONTENT OF CREDIT CONTROL AND DEBT COLLECTION POLICY

4.1 COMPLY WITH THE REQUIREMENTS FOR

- 4.1.1 The adoption and content of a credit control and debt collection policy;
- 4.1.2 The process of community participation specified in section 4 of the Municipal Systems Act; and
- 4.1.3 The annual review of the credit control and debt collection policy.

4.1 CREDIT CONTROL AND DEBT COLLECTION PROCEDURES FOR ASSESSMENT RATES, REFUSE AND SUNDRY DEBTORS

- Where debtors fail to pay their rates and refuse removal account on / or before the due date as indicated on the statement.
- A reminder notice, then a final demand may be delivered or posted after the due date. The final notice will contain a notice that the client may arrange to pay the outstanding balance off in the terms of the credit control policy.
- An acknowledgement of debt agreement (UMLM) must be completed with the Credit control section with valid arrangements for paying off the amount in arrears.
- ➤ If no response has been received in response to the final demand those accounts still outstanding will be handed over for collection and/ or legal action to the attorneys and may be listed at a credit bureau.
- Only account holders with positive proof of identity or an authorised agent with a power of Attorney will be allowed to complete an Acknowledgement of debt.
- Debit orders/stop orders and cheques shall be completed for the monthly repayment of the agreed amount. If the arrangement is dishonoured, the full balance will immediately become payable
- No person will be allowed to enter into a second agreement if the first agreement was dishonoured, except in merit cases.

- Merit cases, where special circumstances prevail, must be treated individually and could amongst others include the following categories;
- Deceased estates
- > Liquidated companies
- Private persons under administration
- Pensioners
- ➤ Any other case not mentioned which can be regarded as merit cases due to the circumstances approved by the CFO.
- Payment of arrears in respect of merit cases shall not exceed 24 months.

4.2 CREDIT CONTROL POLICY TO BE APPLIED FOR INDIGENT HOUSEHOLD

The Indigent (Special Cases) Policy adopted by the UMzimkhulu Municipality Local Municipality shall apply to such special cases.

4.3 TENDERS FOR BUSINESS & BUILDING PLANS

No tender will be allocated to a person/contractor until a suitable arrangement for the repayment of arrears, has been made. No further debt may accrue during contract period.
A condition allowing the municipality to deduct any moneys owing to the municipality from contract payments
No building plans will be approved to consumer debtors that have arrears in his/her municipal account

5 SHORT TITLE AND COMMENCEMENT

This By –Law is called the uMzimkhulu Municipality: Credit Control and Debt Collection By –Law, and takes effect on the date of the publication thereof in the Provincial Gazette or as otherwise indicated in the notice thereto.

UMASIPALA WASEMZIMKHULU



IMITHETHO KAMASIPALA YOKULAWULWA KANYE NOKUQOQWA KWEZIKWELETU

OKUNGEYOKUGCINA YONYAKA WEZI-2017- 2018

IQALA UKUSEBENZA MHLA LULU-01 KUNTULIKAZI WEZI- 2017

IMITHETHO KAMASIPALA YOKULAWULWA KANYE NOKUQOQWA KWEZIKWELETU

<u>ISENDLALELO</u>

Njengalokhu iSigaba 96(a) soMthetho Wezinhlelo Zikamasipala, uHulumeni Wasekhaya: uMthetho, we-2000 (uMthetho uNo.32 wezi-2000), uphoqelela uMasipala waseMzimkhulu ukuba uqoqe yonke imali okungeyawo futhi okufanele ukhokhelwe yona, ngokwezihlinzeko zalo Mthetho kanye nayo yonke eminye imithetho esebenzayo;

Nanjengalokhu iSigaba 96(b) soMthetho Wezinhlelo uyalela uMasipala wendawo yaseMzimkhulu (UMLM) ukuba wamukele, ugcine futhi uqalise ukusebenza inqubomgomo yokulawulwa kanye nokuqoqwa kwezikweletu ehambisana nezinqubomgomo zawo eziqondene nentela kanye nezinkokhelo ezimisiwe futhi ehambisana nezihlinzeko zoMthetho:

Nanjengalokhu iSigaba 97(1) soMthetho Wezinhlelo silayezela ukuthi yini ingubomgomo yokulawulwa kanye nokugogwa kwezikweletu okumele ikuhlinzekele;

Manje yingakho-ke lokhu okulandelayo kwamukelwa ngokuthi yiNqubomgomo Yokulawulwa kanye Nokuqoqwa Kwezikweletu kaMasipala wendawo yaseMzimkhulu (UMLM) njengalokhu kuchaziwe lapha ngezansi.

5. IZINCAZELO ZAMAGAMA

Kulo mthetho kamasipala, nanoma yiliphi igama kumbe inkulumo enikezwe incazelo eMthethweni Wezinhlelo zikaMasipala, we-2000 (uMthetho uNo.32 wezi-2000), uMthetho Wokulawulwa Kwezimali Zikamasipala, wezi- 2003 (uMthetho uNo. 56 wezi-2003) kanye noMthetho Wentela Yezakhiwo Zikamasipala, wezi- 2004 (uMthethi uNo. 6 wezi- 2004), iyoba naleyo ncazelo, ngaphandle uma ingqikithi ikhomba okunye.

'uMasipala' kusho uMasipala waseMzimkhulu;

uMthetho Wezinhlelo zikaMasipala, kusho uMthetho Wezinhlelo Zikamasipala, uHulumeni Wasekhaya: uMthetho, we-2000 (uMthetho uNo.32 wezi-2000);

'iNqubomgomo Yokulawulwa kanye Nokuqoqwa Kwezikweletu' kusho ukuthi le Nqubomgomo izosebenza kuphela ngokumaqondana nemali ekweletwa nokufanele ikhokhelwe uMasipala waseMzimkhulu; intela, imali ekhokhwayo, inhlawulo eyengeziwe, inhlawulo, inkokhelo emisiwe maqondana nokuhlinzekwa kokuthuthwa kwemfucuza. Inzalo etholakala noma ezotholakala maqondana nanoma yiyiphi imali ekweletwa futhi okufanele ikhokhelwe yona uMasipala wendawo yaseMzimkhulu ngokumayelana nentela noma izinsiza ngokunjalo nenhlawulo yokuqoqa.

6. INHLOSONGQANGI

Inhlosongqangi yalo mthetho kamasipala ukunikeza umhlahlandlela wokuqalisa ukusebenza kweNqubomgomo Yokulawulwa kanye Nokuqoqwa Kwezikweletu njengalokhu kuningwe eMthethweni Wezinhlelo Zikamasipala Kuhulumeni Wasekhaya.

7. UKUSETSHENZISWA KWALO MTHETHO KAMASIPALA

Le ngubomgomo isebenza kuyona yonke indawo kaMasipala.

Umkhandlu unelungelo lokwahlukanisa phakathi kwemikhakha yamakhasimende, abakweletayo, izinsiza noma amaqophelo ezinsiza uma esebenzisa inqubomgomo.

Umkhandlu uma usebenzisa inqubomgomo yokulawulwa kanye nokuqoqwa kwezikweletu uzogwema ukubandlulula njengalokhu kungavunyelwe nguMthethosisekelo ngaphandle uma kubonakala ukuthi ukubandlulula akuchemile njengoba kuvunyelwe nguMthethosisekelo.

8. OKUQUKETHWE YINQUBOMGOMO YOKULAWULWA KANYE NOKUQOQWA KWEZIKWELETU

8.1 IHAMBELANA NOKUDINGEKAYO

- 4.1.1 Ekwamukelweni kanye nakulokho okuqukethwe yinqubomgomo yokulawulwa kanye nokuqoqwa kwezikweletu;
- 4.1.2 ohlelweni lokubamba iqhaza komphakathi okubalulwe esigabeni 4 soMthetho Wezinhlelo Zikamasipala; kanye
- 4.1.3. nasekubuyekezweni konyaka kwenqubomgomo yokulawulwa kanye nokuqoqwa kwezikweletu.

8.2 INQUBO YOKULAWULWA KANYE NOKUQOQWA KWEZIKWELETU MAQONDANA NABAKWELETA INTELA YOKUHLOLA, YOKUTHUTHWA KWEMFUCUZA KANYE NABAKWELETA IZINDLEKWANA EZINCANE EZEHLUKAHLUKENE.

- Lapho abakweletayo behluleka ukukhokha izikweletu zabo zentela kanye nezokuthuthwa kwemfucuza ngosuku noma ngaphambi kwalo njengalokhu kukhonjiswe esitatimendeni.
- lsaziso sokukhunjuzwa, bese kuba ngesokubelesela okungesokugcina singathunyelwa noma siposwe emva kosuku olumiselwe ukuba kukhokhwe ngalo. Isaziso okungesokugcina sizobandakanya isaziso sokuthi ikhasimende lingahlela ukuba likhokhe imali esilele ukukhokhwa ngokwenqubomgomo yokulawulwa kwezikweletu.
- Isivumelwano sokuvuma ukukhokha isikweletu ku-UMLM kumele siphothulwe nabophiko lokulawulwa kwezikweletu sihambisane nezinhlelo ezizwakalayo zokukhokhwa kwemali esilele ukukhokhwa.
- Uma kungekho mpendulo etholakalayo emva kokuthunyelwa kwencwadi ebeleselayo yokugcina, lezo zikweletu ezisasilele ukukhokhwa ziyodluliselwa kubameli ukuba ziqoqwe kanye/ noma ukuze kuthathwe izinyathelo zomthetho futhi zingafakwa ohlwini lwabantu abasezikweletini (credit bureau).
- Abantu abanama-akhawunti kumasipala kuphela abanobufakazi obubambekayo bobubona noma umphatheli onelungelo lokusayina eligunyazwe nangummeli oyovunyelwa ukugcwalisa ifomu lesivumelwano sokuvuma ukukhokha isikweletu.
- Ama- debit/ Stop orders (izimali ezidonswa ebhange) okukhokhela isikweletu kanye namasheke kuyogcwaliswa ukukhokhela isamba okuvunyelwene ngaso nyanga zonke. Uma isivumelwano singagcinwanga, kuyobe sekufanele ngokushesha kukhokhwe yonke imali esele ngokugcwele
- Akekho umuntu oyovunyelwa ukwenza isivumelwano sesibili uma esokuqala singagcinwanga, ngaphandle uma kunezimo ezithile zokufaneleka.
- Izimo zokufaneleka, lapho izimo eziyisipesheli ziphoqa, kumele zibhekelelwe ngokomuntu ngamunye, kanti phakathi kokunye, zingabandakanya le mikhakha elandelayo;
- > Impahla yalowo oshonile
- > Izinkampani ezihlakaziwe ngenxa yokuhluleka ukukhokha izikweletu
- Abantu nje asebethathelwe izinyathelo zenkantolo maqondana nezikweletu zabo
- Abahola impesheni
- Nanoma yisiphi esinye isimo esingabaliwe esingathathwa ngokuthi isimo sokufaneleka ngenxa yezimo ezigunyazwe yiSikhulu Esiphezulu Sezezimali (CFO).
- ➤ Ukukhokhwa kwesikweletu esilele ukukhokhwa ngokumaqondana nezimo zokufaneleka akumele kweqe ezinyangeni ezingama-24.

8.3 INQUBOMGOMO YOKULAWULWA KWESIKWELETU KUMELE ISETSHENZISWE EMINDENINI YABAHLWEMPU

INqubomgomo ebhekele abahlwephu (izimo eziyisipesheli) eyamukelwe nguMasipala wendawo yaseMzimkhulu izosebenza kulezo zimo eziyisipesheli.

4.4 AMATHENDA AMAPULANI AMABHIZINSI KANYE NAWEZAKHIWO

Ayikho ithenda eyonikezwa umuntu kumbe usonkontileka kuze kube wenza isivumelwano esifanelekile sokukhokha imali esilele. Angeke sakhula isikweletu ngesikhathi sokuqhubeka kwesivumelwano.
Umbandela ovumela umasipala ukuba ubambe yinoma yiyiphi imali ekweletwa umasipala ngokwenkontilaki yokukhokha
Awekho amapulani ezakhiwo azogunyazwa amakhasimende akweletayo ngokusilela emuva ukukhokha isikweletu sawo sikamasipala

9. ISIHLOKO ESIFISHANE KANYE NOKUQALISA UKUSEBENZA KWALE MITHETHO KAMASIPALA

Lo Mthetho kamasipala ubizwa ngokuthi uMthetho kaMasipala waseMzimkhulu Wokulawulwa kanye Nokuqoqwa Kwezikweletu, futhi uyoqala ukusebenza ngosuku oyoshicilelwa ngalo kuGazethi kaHulumeni noma njengalokhu kukhonjiswe ngenye indlela kulesi saziso.

UMZIMKHULU LOCAL MUNICIPALITY



PROPERTY RATES BY-LAWS FINAL 2017- 2018

EFFECTIVE AS FROM 01 JULY 2017

UMZIMKHULU MUNICIPALITY

PROPERTY RATES BY-LAWS

1. LEGISLATIVE CONTEXT

- 1.1 Whereas section 229 (1) of the constitution requires a municipality to impose rates on property and surcharges on fees for the services provided by or on behalf of the municipality.
- 1.2 And Whereas Section 6 of the Municipal Property Rates Act, 2004(No. 6 of 2004) requires a Municipality to adopt by-laws to give effect to the implementation of its Property Rates Policy.
- 1.3 Now therefore the Municipal Council of UMzimkhulu Local Municipality approves and adopts the following Property Rates by-laws.

2. **DEFINITIONS**

In this by-law, any word or expression to which a meaning has been assigned in the Local Government Municipal Property Rates Act, 2004(Act No 6 of 2004), shall bear the same meaning unless the context indicates otherwise

'Municipality' means (name of the municipality);

'Property rates Act' means the Local Government: Municipal Property Rates Act, 2004 (Act No 6 of 2004);

'Rates Policy' means the policy on the levying of rates on rateable properties of the UMzimkhulu Municipality, contemplated in chapter 2 of the Municipal Property Rates Act.

3. APPLICATION OF THESE BY-LAWS.

In imposing the rate in the rand for each annual operating budget component, the Municipality shall grant exemptions, rebates and reductions to the categories of properties and categories of owners as allowed for in these by-laws.

4. DIFFERENT CATEGORIES OF PROPERTY

Section 8 of the Act provides for different categories of property that may be adopted by Municipalities for the purpose of levying different rates and/or exemptions and rebates. UM Council has adopted the following categories:

- i) Agricultural properties
- ii) Agricultural Smallholding properties
- iii) Business or Commercial properties
- iv) Communal land properties
- v) Industrial properties.
- vi) Municipal properties.
- vii) Public service infrastructure.
- viii) Residential properties.
- ix) State owned properties.
- x) Properties of public worship

5. CONTENTS OF A RATE POLICY

The Rates Policy shall, inter alia:

- 5.1. Apply to all rates levied by the Municipality pursuant to the adoption of its Annual Budget;
- 5.2. Comply with the requirements for:
 - 5.2.1. the adoption and contents of a rates policy specified in section 3 of the Act;
 - 5.2.2. the process of community participation specified in section 4 of the Act; and
 - 5.2.3. the annual review of a Rates Policy specified in section 5 of the Act.
- 5.3. Provide for principles, criteria and implementation measures that are consistent with the Municipal Property Rates Act for the levying of rates which the Council may adopt; and
- 5.4. Provide for enforcement mechanisms that are consistent with the Municipal Property Rates Act and the Local Government: Municipal Systems Act, 2000 (Act No. 32 of 2000).

6. PAYMENT OF RATES

- 10.1. The rates levied on the properties shall be levied and payable on a Monthly basis;
- 10.2 The municipality shall determine the due dates for payments and this Dates hall appear on the accounts forwarded to the owner/ tenant/ occupants/ agent;
- 10.3 Interest on arrears rates shall be calculated in accordance with the Provisions of the Credit Control and Debt Collection Policy of the Municipality.
- 10.4 If a property owner who is responsible for the payment of property rates in terms of these by-laws fails to pay such rates in the prescribed manner, it will be recovered from him/her in accordance with the provisions of the Credit Control and Debt Collection Policy of the Municipality.
- 10.5 Arrears rates shall be recovered from tenants, occupiers and agents of the owner, in terms of section 28 and 29 of the Act as follows:-

If an amount, due for rates levied on a property, is not paid by the owner by the due date as shown on the account and no reaction is forthcoming from the owner after two written reminders have been issued, the Municipality shall recover the amount in full or partially as follows:-

- From the agent who is lawfully responsible to collect commission or rental in
- II) respect of the property concerned;
- III) From a tenant or occupier of the property, only after an attempt was made to collect it from an agent refers to in (I) but such attempt was unsuccessful or no such agent exists or only a part of the outstanding amount could successfully be recovered.
- 10.6 The amount recoverable is limited to the amount as stipulated in the Act and it may only be recovered after written notice has been served on the party concerned (tenant, occupier or agent) of the rates due and payable, but not yet paid by owner of the property.
- 10.7 The notice referred to in 10.6 shall give the party concerned at least 14 calendar days to pay the outstanding rates.
- 10.8Where the rates levied on a particular property have been incorrectly determined, whether because of an error or omission on the part of the municipality or false information provided by the property owner concerned ora contravention of the permitted use to which the property concerned may be put, the rates payable shall be appropriately adjusted for the period extending from the date on which 15 the error or

- omission is detected back to the date on which rates were first levied in terms of the current valuation roll.
- 10.9 In addition, where the error occurred because of false information provided by the property owner or as a result of a contravention of the permitted use of the property concerned, interest on the unpaid portion of the adjusted rates payable shall be levied in terms of the municipality's Credit Control and Debt Collection Policy.
- 10.10 When levying rates, a municipality must levy the rate for a financial year, and this rate lapses at the end of the financial year for which it was levied:
 - (i) The levying of rates must form part of a municipality's annual budget
 - (ii) process, and at the time of its budget, review the amount in the Rand of its current rates in line with its annual budget for the next financial year.
 - (iii) A rate levied for a financial year may be increased during a financial year
 - (iv) only when required in terms of a financial recovery plan (Section 28(6) of the MFMA).
- (iii) A rate becomes payable as from the start of a financial year.
- 10.11 The municipality shall as part of each annual operating budget determine a rate in the rand for every category. Rates are levied in accordance with the MPRA as an amount in the rand based on the market value of all rateable property as reflected in the valuation roll and any supplementary valuation roll.

7. ACCOUNT TO BE FURNISHED

- 11.1 The municipality will furnish each person liable for the payment of rates With a written account, which will specify:-
- (i)The amount due for rates payable;
- (ii) The date on or before which the amount is payable;
- (iii) How the amount was calculated;
- (iv) The market value of the property; and
- (v) Rebates, exemptions, reductions or phasing-in, if applicable.

- 11.2 A person liable for payment of rates remains liable for such payment, whether or not such person has received a written account from the municipality. If the person concerned has not received a written account, he/she must make the necessary enquiries with the municipality.
- 11.3 In the case of joint ownership, the municipality shall consistently, in order to minimise costs and unnecessary administration, recover rates from one of the joint owners provided the owners grant consent.

12.FREQUENCY OF VALUATION

- 12.1 The municipality shall prepare a new valuation roll every 4 (four) years, with the option to extend the validity of the valuation roll to 5 (five) years with the approval of the MEC for Local Government and Housing in the province.
- 12.2 In accordance with the Act the municipality, under exceptional circumstances, may decide to extend the validity of the valuation roll to 5 (five) years by applying for approval to the MEC for Local Government and Housing in the province.
- 12.3 Supplementary valuations may be done on a continual basis but at least on annual basis.

13. REGULATION REVIEW PROCESSES

The Property Rates by-laws shall be reviewed on an annual basis to ensure that they comply with the Municipality's strategic objectives as contained in the Integrated Development Plan and with legislation.

14.OFFENCESANDPENALTIES

Anyone who provides false information in contravention of these by-laws shall be guilty of an offence and if found guilty shall be liable to a fine not exceeding a fine for such an offence as stated in the Adjustment of Fines Act or to imprisonment for a period not exceeding 6 (six) months.

15. SHORT TITLE AND COMMENCEMENT

- 15.1 These By-Laws may be cited as The Municipal Property Rates By-Laws and takes effect on the 01 July 2015
- 15.2 These by-laws shall come into operation on the date on which they are Published in the Government Gazette.

UMASIPALA WASEMZIMKHULU



IMITHETHO KAMASIPALA YENTELA YEZAKHIWO ZIKAMASIPALA

OKUNGEYOKUGCINA YONYAKA WEZI-2017-2018

Iqala ukusebenza kusuka mhla lulu-01 kuNtulikazi wezi= 2017

UMasipala waseMzimkhulu, ngokwesigaba 6 soHulumeni Basekhaya: soMthetho Wentela Yezakhiwo zikaMasipala, wezi-2004, ngokuthatha isinqumo uNo. wamukela uMthetho kaMasipala Wentela Yezakhiwo zikaMasipala njengalokhu kubalulwe lapha ngezansi.

UMASIPALA WASEMZIMKHULU

IMITHETHO KAMASIPALA EQONDENE NENTELA YEZAKHIWO

1. ISENDLALELO

- 1.1 NJENGALOKHU iSigaba 229 (1) soMthethosisekelo siyalela umasipala ukuba uphoqelele ukukhokhwa kwentela eqondene nezakhiwo kanye nenhlawulo yezinsiza ezihlinzekwe ngumasipala noma egameni lawo.
- 1.2 NANJENGALOKHUiSigaba 6soMthetho Wentela Yezakhiwo zikaMasipala, wezi-2004(uNo. 6 wezi-2004) uyalela uMasipala ukuba wamukele imithetho kamasipala ezokwenza ukuba kuqaliswe ukusebenza kweNqubomgomo yawo yeNtela kaMasipala.
- 1.3Manje yingakho-ke uMkhandlu kaMasipala weNdawo yaseMzimkhulu ugunyaza futhi wamukela le Mithetho kaMasipala Yentela Yezakhiwo zikamasipala.

2. IZINCAZELO ZAMAGAMA

Kulo mthetho kamasipala, nanoma yiliphi igama kumbe inkulumo enikezwe incazeloeMthethweni Wentela Yezakhiwo Zikamasipala, wezi- 2004 (uMthethi uNo. 6 wezi- 2004), iyoba naleyo ncazelo, ngaphandle uma ingqikithi ikhomba okunye.

'uMasipala' kusho uMasipala waseMzimkhulu;

'UMthetho Wentela Yezakhiwo zikaMasipala' kusho: uMthetho Wentela Yezakhiwo zikaMasipala: uHulumeni Wasekhaya, wezi- 2004 (uMthetho uNo. 6 wezi-2004);

'Inqubomgomo Yezentela' kusho inqubomgomo yokunqunywa kwentela yezakhiwo ezikhokhelwa intela zikaMasipala waseMzimkhulu, okuningwe naayo esahlukweni 2 soMthetho Wentela Yezakhiwo zikaMasipala.

3. UKUSETSHENZISWA KWALE MITHETHO KAMASIPALA.

Ekuphogeleleni ukukhokhwa kwentela ngokwamarandikwengxenye yesabelomali sokusebenza sonyaka ngayinye, uMasipala kuyomele anikezele ngokukhululwa, izaphulelo kanye nezimbuyiselo kulezo zakhiwo ezisemikhakheni ethile ngokunjalo nangokwezinhlobo zabanikazi abavumelekile kule mithetho kamasipala.

4. IMIKHAKHA EYAHLUKENE YEZAKHIWO

Isigaba 8 soMthetho sihlinzekela imikhakha eyehlukeneyezakhiwo ngokuthi zingemukelwa ngoMasipala ngenjongo yokukhokhisa intela eyahlukene kanye/ noma ukukhululwa nokwaphulelwa. UMkhandlu waseMzimkhulu ugunyaze le mikhakha elandelayo:

- i) Umhlaba ongamapulazi
- ii) Umhlaba ongamapulaziamancane
- iii) Izakhiwo zamabhizinisi noma zokuhweba
- iv) Umhlaba womphakathi
- v) Izimboni.
- vi) Izakhiwo zikamasipala
- vii) Ingqalasizinda yezeMisebenzi kaHulumeni.
- viii) Izakhiwo ezihlala abantu.
- ix) Izakhiwo okungezikahulumeni.
- x) Izakhiwo zokukhonza zomphakathi

5. OKUQUKETHWE YINQUBOMGOMO YENTELA

INqubomgomo yentela kamasipala kumele, phakathi kokunye:

- 5.1. Isebenze kuyo yonke intela kamasipala enqunywa nguMkhandlu kulandela ukwamukelwa kweSabelomali sawo soNyaka;
- 5.2. ihambisane nezidingo:
 - 5.2.1. zokwamukelwa kanye nokuqukethwe yinqubomgomo yentela kamasipala okubalulwe esigabeni 3 soMthetho;
 - 5.2.2. zohlelo lokubamba iqhaza komphakathi olubalulwe esigabeni 4 soMthetho; kanye
 - 5.2.3. nezokubuyekezwa kweNqubomgomo Yentela kaMasipala okwenziwa ngonyaka okubalulwe esigabeni 5 soMthetho.

- 5.3. Ihlinzekele imigomo, izindlela okumele zilandelwe kanye nezindlela zokuqalisa kokusebenza kwayo ezihambisana noMthetho Wentela Yezakhiwo Zikamasipala eziyokwamukelwa nguMkhandlu; futhi
 - 5.4. Ilhlinzekele izindlela zokuphoqelela umthetho ezihambisana noMthetho Wentela Yezakhiwo Zikamasipala kanye nouMthetho Wezinhlelo ZikamasipalakuHulumeni Wasekhaya:, wezi- 2000 (uMthetho uNo. 32 wezi- 2000).

6. <u>UKUKHOKHWA KWENTELA</u>

- 6.1.intela enqunywe ngokwezakhiwo kumele inqunywe futhi ikhokhwe njalo ngenyanga;
- 6.2 Umasipala kumele unqume izinsuku okumele kukhokhwe ngazo futhi lezi zinsuku kumele zikhonjiswe encwadini yesikweletu ethunyelelwa umnikazi/oqashile/ abasebenzisa isakhiwo/ umphatheli womnikazi;
- 6.3 Inzalo yentela esilele emuva ukukhokhwa kumele ibalwe ngokuhambisana nezihlinzeko zeNqubomgomo Yokulawulwa kanye Nokuqoqwa Kwezikweletu kaMasipala.
- 6.4 Uma umnikazi wesakhiwo onesibopho sokukhokha intela yesakhiwo ngokwale mithetho kamasipala ehluleka ukukhokha leyo ntela ngendlela enqunyiwe, iyofunwa kuyena ngokuhambelana nezihlinzeko zeNqubomgomo Yokulawulwa kanye Nokuqoqwa Kwentela kaMasipala. 6.5 intela esilele emuva ukukhokhwa iyofunwa kulabo abaqashile, abasebenzisa isakhiwo kanjalo nakubaphatheli bomnikazi, ngokwesigaba 28 no 29 soMthetho, kanje:-

Uma inaniokumele likhokhelwe intela enqunyiwe yesakhiwo, umnikazi engalikhokhile ngosuku okufanele likhokhwe ngalo njengoba kukhonjisiwe encwadini yesikweletu futhi singekho isinyathelo esiqhamuka kumnikazi masinyane emva kwezikhumbuzo ezimbili ezibhaliwe anikezwe zona, kumele uMasipala ufune leso samba esiphelele noma ingxenye yaso, kanje:-

- Kumphatheli ogunyazwe ngokusemthethweni ukuba aqoae ikhomishini noma imali yerenti maqondana nesakhiwo esithintekayo;
- II) Kulowo oqashile noma osebenzisa isakhiwo, kuphela emva komzamo owenziwe wokusifuna kumphatheli okubhekiswe kuye ephuzwini (I) kodwa lowo mzamo wangaphumelela kumbe engekho umphatheli noma kuyingxenye kuphela yenani elisilele elingatholakala ngempumelelo.

- 6.6 Inani elifunekayolilingana ncamashi I wuMthetho futhi lingafunwakuphela emva kokuba uhlangothi oluthintekayo (lowo oqashile, osebenzisa isakhiwo noma umphatheli) selukhishelwe isaziso esibhaliwe sentela okumele ikhokhwe, kodwa umnikazi wesakhiwo engakayikhokhi.
- 6.7 Isaziso okubhekiswe kuso ephuzwini 6.6 kumele sinikeze uhlangothi oluthintekayo okungena izinsuku eziyi-14 zokukhokha intela esilele ukukhokhwa.
- 6.8Lapho intela enqunyiwe maqondana nesakhiwo esithile inqunywe ngokungeyikho, okungaba yingenxa yephutha noma ukunganaki nje kukamasipala kumbe ulwazi olungelona iqiniso oluhlinzekwe ngumnikazi wesakhiwo esithintekayo noma ukwaphulwa kwendlela yokusetshenziswa okugunyaziwe kwesakhiwo esithintekayo, intela ekhokhwayo kumele ilungiswe ngendlela efanelekile esikhathini esinwetshiwe kusuka osukwini lapho iphutha noma ukunganaki okuhlonziwe kusuka osukwini lapho intela inqunywa okokuqala ngokomqulu oqukethe imininingwane yazo zonke izakhiwo wamanje.
- 6.9 Ngaphezu kwalokhu, lapho iphutha elenzeke ngenxa yokuthi umnikazi wesakhiwo uhlinzeke ulwazi olungelona iqiniso noma ngenxa yokuphulwa kwendlela yokusetshenziswa okugunyaziwe kwesakhiwo esithintekayo, kuyofanele kukhokhwe inzalo etholakala ngengxenye engakhokhiwe yentela elungiswe kabusha ekhokhwayo kumele inqunywe ngokweNqubomgomo Yokulawulwa kanye Nokuqoqwa Kwezikweletu kaMasipala.
- 6.10 uma kunqunywa intela, kumele umasipala unqume intela yonyaka wezimali, futhi le ntela iphelelwa yisikhathi sokusebenza ekupheleni konyaka wezimali lowo ekade inqunyelwe wona:
 - (i) Ukunqunywa kwentela kumele kube yingxenye yenqubo yesabelomali sonyaka sikamasipala,
 - (ii) Kanti futhie esikhathini sesabelomali sawo, ukubuyekezwa kwesamba ngokwamaRandi entela yamanje yawo ngokuhambisana nesabelomali sawo sonyaka okungesonyaka wezimali olandelayo.
 - (iii) Intela enqunyiwe yonyaka wezimali ingakhushulwa ngawo lowo nyaka wezimali
 - (iv) Kuphela nje uma kudingeka ngokohlelo lokubuyiswa kwezimali (Isigaba 28(6) se-MFMA).
- (iii) Intela iqala ukukhokhwa nje uqala unyaka wezimali.
- 6.11 Umasipala kumele, njengalokhu kuyingxenye yesabelomali sokwenziwa komsebenzi, unqume intela ngokwamarandi yayo yonke imikhakha. Intela inqunywa ngokuhambelana ne-MPRA ibe yisamba ngokwamarandi

esithathiselwa kwintengo yasemakethe yazo zonke izakhiwo ezikhokhelwa intela njengoba kukhonjiswe kumqulu oqukethe imininingwane yazo zonke izakhiwo kanye nanoma yimuphi umqulu oqukethe imininingwane yazo zonke izakhiwo owengeziwe.

7. IZINCWADI ZEZIKWELETU OKUMELE ZINIKEZELWE

- 7.1 UMasipala uyonikeza umuntu ngamunye ofaneleke ukuba akhokhe intela incwadi ebhalwe isikweletu, ezobalula:-
- (i)isamba sentela okumele ikhokhwe;
- (ii) usuku lolo noma okungaphambi kwalo okufanele isamba leso sikhokhwe naalo;
- (iii) ukuthi kubalwe kwafinyelelwa kanjani emalini okufanele ukuba ikhokhwe;
- (iv) intengo yasemakethe yesakhiwo; kanye
- (v) Izephulelo, ukukhululwaukukhokha, ukuncishiswa kwesamba noma ukugaliswa ukusebenza kwentela, uma kukhona.
- 7.2 umuntu onesibopho sokukhokhwa kwentela uhlala ebophezelekile ukuba akhokhe, noma ngabe lowo muntu akayitholanga incwadi yesikweletu evela kumasipala. Uma umuntu othintekayo engazange wayithola incwadi yesikweletu kumele athathe izinyathelo ezifanelekile zokubuza kumasipala.
 7.3 esimweni lapho, kunobunikazi obuhlanganyele, kumele umasipala njalo, ukuze anciphise izindleko kanye nokulawulwa okungenasidingo, afune intela kumnikazi oyedwa walabo abahlanganyele, inqobo nje uma abanikazi

8.ISIKHATHI SOKUHLOLWA KWEZAKHIWO

benikeze imvume.

- 8.1 UMasipala kumele ulungise umqulu oqukethe imininingwane yazo zonke izakhiwoomusha njalo eminyakeni emine 4, okuvumelekile nokuthi unwebe ukusebenza ngokusemthethweni komqulu oqukethe imininingwane yazo zonke izakhiwokube yiminyaka emihlanu 5 ngemvume kaNgqongqoshe Wezohulumeni Basekhaya kanye Nezezindlu esifundazweni.
- 8.2 Ngokuhambisana noMthetho, uMasipala, ngaphansi kwezimo eziyisipesheli, unganquma ukunwetshwa kokusebenza ngokusemthethweni komqulu oqukethe imininingwane yazo zonke izakhiwokube yiminyaka emihlanu 5 ngokuba kufakwe isicelo sokuthola imvume kaNgqongqoshe Wezohulumeni Basekhaya kanye Nezezindlu esifundazweni.
- 8.3 Imiqulu equkethe imininingwane yazo zonke izakhiwoeyengeziwe ingenziwa njalo ngokuqhubekayo kodwa okungenani njalo ngonyaka.

9. IZINHLELO ZOKUBUYEKEZWA KOMTHETHONQUBO

IMithetho kamasipala eqondene nentela yezakhiwo kumele ibuyekezwe njalo ngonyaka ukuze kuqinisekiswe ukuthi iyahambisana nezinhlosongqangi zokusebenza zikaMasipala njengalokhu kuqukethwe oHlelweni Lwentuthuko Edidiyele kanye nasemithethweni esebenzayo.

10.AMACALA KANYE NEZINHLAWULO

Yinoma ngubani ohlinzeka ulwazi olungelona iqiniso ngokwaphula le mithetho kamasipala uyobekwa icala lokwaphula umthetho futhi uma etholwa enecala uyoyalelwa ukuba akhokhe inhlawulo engeqile kunhlawulo yalokho kwaphulwa komthetho njengalokho kubalulwe eMthethweni Wokuhlelwa Kwezinhlawulo noma uyogqunywa ejele isikhathi esingeke seqa ezinyangeni eziyisithupha (6).

11. <u>ISIHLOKO ESIFISHANE KANYE NOKUQALISA UKUSEBENZA KWALE MITHETHO</u> KAMASIPALA

- 11.1 Le Mithetho kaMasipala ingabizwa ngokuthi iMithetho kaMasipala Yentela Yezakhiwo Zikamasipala futhi iyoqala ukusebenza mhla lu-01 kuNtulikazi wezi- 2015.
- 11.2 Le Mithetho kaMasipala iyoqala ukusebenza ngosuku eyoshicilelwa ngalo kuGazethi kaHulumeni.

UMZIMKHULU LOCAL MUNICIPALITY



TARIFF BY-LAWS FINAL 2017-2018

EFFECTIVE AS FROM 01 JULY 2017

UMZIMKHULU MUNICIPALITY: TARIFF BY-LAW

TARIFF BY-LAW

To provide for the adoption and implementation of a tariff policy; for the power to levy and recover fees, charges and tariffs and for matters incidental thereto.

PREAMBLE

WHEREAS section 229(1) of the Constitution authorises a municipality to impose

- (a) Rates on property and surcharges on fees for services provided by or on behalf of a municipality; and
- (b) If authorised by national legislation, other taxes, levies and duties appropriate to local government or to the category of local government into which that municipality falls;

WHEREAS section 75A of the Local Government: Systems Act, 2000 (Act 32 of 2000)authorizes a municipality to levy and recover fees, charges or tariffs in respect of any function or service of the municipality, and to recover collection charges and interest on any outstanding amount.

WHEREAS in terms of section 74(1) of the Systems Act, a municipal council must adopt and implement a tariff policy on the levying of fees for a municipal service provided by the municipality or by way of service delivery agreements which complies with the provisions of the Systems Act, the Local Government: Municipal Finance Management Act, 2003 (Act 56 of 2003) and any other applicable legislation.

WHEREAS in terms of section 75(1) of the Systems Act, a municipal council must adopt by-laws to give effect to the implementation and enforcement of its tariff policy WHEREAS in terms of section 75(2) of the Systems Act, by-laws adopted in terms of subsection 75(1) may differentiate between different categories of users, debtors, service providers, services, service standards and geographical areas as long as such differentiation does not amount to unfair discrimination.

Notice is hereby given in terms of section 13 of the Local Government: Municipal Systems Act, 2000 (Act 32 of 2000) that the Council of UMzimkhulu Municipality has made the bylaws set out hereunder:

NOW THEREFORE be it enacted by the Municipality of UMzimkhulu as follows:

1. DEFINITIONS

In this By-laws, unless the context otherwise indicates-

"Municipality" means the UMzimkhulu Municipality;

"**Tariff policy**" means a tariff policy adopted by the Municipality in terms of the Systems Act and this By-laws;

"Constitution" means the Constitution of the Republic of South Africa, 1996 (Act 107 of 1996);

"Credit Control and Debt Collection By-laws and Policy" means the Municipality's Credit Control and Debt Collection By-laws and Policy as required by sections 96(b), 97 and 98 of the Systems Act;

"Systems Act" means the Local Government: Municipal Systems Act, 2000 (Act 32 of2000).

"tariff" means fees, charges, or any other tariffs levied by the Municipality in respect of any function or service provided by the Municipality, excluding rates levied by the Municipality in terms of the Local Government: property Rates Act, 2004 (Act 6 of 2004).

2. ADOPTION AND IMPLEMENTATION OF TARIFF POLICY

- (a) The municipality must adopt and implement a tariff policy on the levying of fees for municipal services provided by the municipality itself or by way of service delivery agreements, and which complies with provisions of the Municipal System Act, the Municipal finance Management Act and any other applicable legislation.
- (b) The tariff policy adopted in terms of subsection (1) must be reviewed annually by the Municipality.
- (c) The Municipality shall not be entitled to impose tariffs other than in terms of a valid tariff policy.

3. CONTENT OF TARIFF POLICY

- 3.1 The Municipality's tariff policy applies to all tariffs imposed by the a municipality.
- 3.2 The Tariff policy must reflect the principles referred to in the Municipal System Act, namely that
- (a) Users of municipalservices should be treated equitably in the application of tariffs:
 - (b)The amount individual users pay for municipal services should generally be in proportion to their used of that services;
 - (i) Poor households must have access to at least basic services through
 - Tariffs that cover only operating and maintenance cost;
 - Special tariffs or life line tariffs for low level of use or consumption of services or for basic levels of service:
 - Any other direct or indirect method of subsidisation of tariffs for poor households;
 - (ii) Tariffs must reflect the costs reasonably associated with rendering the services ,including capital ,operating ,maintenance, administration and replacement cost, and interest charges ;
 - (iii) Tariffs must be set at levels that facilitate the financial sustainability of the service taking into account subsidisation from sources other than service concerned;
 - (iv) Provision may be in appropriate circumstances for a surcharge on tariff for a services;
 - (v) Provision may be made for promotion of local economic development through special tariffs for categories of commercial and industrial users:
 - (vi) The economical efficient and effective use of resources, the recycling of waste, and other appropriate environmental objectives must be encouraged; and
 - (vii) The extent of subsidisation of tariffs for poor households and other categories of users should be fully disclosed.

3.3 The municipality's tariffs policy must

(a) Specify the manner in the referred to in subsection(2) are to be implemented; Specify the basis of differentiation ,if any ,between different categories of users,debtors,service provider ,services, services standard ,geographical area and other matters as long as the differentiation does not amount to unfair discrimination; and (b) Include any further enforcement mechanisms the municipality may wish to impose in addition to those contained in the Credit Control and Debt Collection By –Law and Policy.

4. GENERAL POWER TO LEVY AND RECOVER FEES, CHARGES AND TARIFFS

- 4.1 The Municipality has the power to
 - (a) Levy and recover fees ,charges or tariffs in respect of any function or service of the municipality; and
 - (b) Recover collection charges and interest on any outstanding amount.
- 4.2 Fees charges and tariffs referred to subsection (1) are levied by resolution passed by the municipal council with a supporting vote of majority of its members.
- 4.3 After a resolution contemplated in terms of subsection (2) has been passed, the municipal manager must, without delay.
 - (a) Conspicuously display a copy of the resolution for a period of at least 30 days at the as the city Hall and at such other places within the municipality to which the public has access as the municipal manager may determine;
 - (b) Push in a newspaper of general circulation in the municipality a notice starting
- 4.4 Has been passed by the council;
- (i) that a resolution as contemplated in subsection
- (ii) that a copy of the resolution is available for public inspection during office hours at the City Hall and at the other places specified in the notice; and
- (iii)The date on which the determination will come into operation; and (c) seek to convey the information referred to in paragraph (b) to the local community by means of radio broadcasts covering the area of the municipality.
- 4.5 The Municipal manager must forthwith send a copy of the notice referred to in subsection 3(b) to the MEC for local government concerned

5. ENFORCEMENT OF TARIFF POLICY

- 5.1 The Municipality's tariffs policy shall be enforced through
 - (a) Its Credit Control and Debt Collection By -Law and policy; and
 - (b) Any other enforcement mechanism stipulated in the Tariff policy.

6. **DELEGATIONS**

- 6.(1) Subject to the constitution and applicable nation and provincial law ,any-
 - (a) Power ,excluding a power referred to in section 160(2) of the Constitution ;
 - (b) Duty conferred, in terms of this By –Law, upon the Council or on any of the Municipality's other political structures, political office bearers councillors or staff members, to an entity within, or a staff member employed by, the Municipality.
- 6.(2) The delegation in terms of sub- section (1) must be effected in accordance with the system with the system of delegation adopted by the Council in accordance with section 59(1) of the Local Government: Municipal Systems Act ,2000 (Act No. 32 of 2000), subject to the criteria set out in section 59(2) of said Act."
- 6(3) Any delegation contemplated in this section must be recorded in the System of Delegations, which must contain information on the
 - (a) Entity or person issuing the delegation or sub-delegation;
 - (b) Recipient of the delegation or sub-delegation; and
 - (c) Conditions attached to the delegation or sub-delegation. Short Tittle and Commencement.

7.SHORT TITLE AND COMMENCEMENT

This By –Law is called theuMzimkhulu Municipality: Tariff By –Law, andtakes effect on the date of the publication thereof in the Provincial Gazette or as otherwise indicated in the notice thereto.

UMASIPALA WASEMZIMKHULU



IMITHETHO KAMASIPALA EQONDENE NEZINKOKHELO EZIMISIWE

OKUNGEYOKUGCINA YONYAKA WEZI- 2017-2018

IQALA UKUSEBENZA MHLA LULU-01 KUNTULIKAZI WEZI- 2017

UMTHETHO KAMASIPALA OQONDENE NEZINKOKHELO EZIMISIWE KAMASIPALA WASEMZIMKHULU

UMTHETHO KAMASIPALA OQONDENE NEZINKOKHELO EZIMISIWE

Ukuhlinzekela ukwamukelwa kanye nokuqalisa ukusebenza kwenqubomgomo eqondene nezinkokhelo ezimisiwe; amandla okunquma kanye nokubuyisa izimali, izinhlawulo kanye nezinkokhelo ezimisiwe okufanele zikhokhwe ngokunjalo nezimo ezihambisana nalokho.

ISENDLALELO

NJENGALOKHU isigaba 229 (1) soMthethosisekelo sigunyaza umasipalaukuba ungume

- (c) Intela yezakhiwo kanye nenhlawulo eyengeziweyezinsiza ezihlinzekwe ngumasipala kumbe egameni lawo; futhi
- (d) Uma kugunyazwe ngumthetho kazwelonke, ezinye izintela, ilevi kanye nemisebenzi efanele uhulumeni wasekhaya noma uhlaka lukahulumeni wasekhaya umasipala ongena ngaphansi kwalo;

NJENGALOKHU isigaba 75(1) soMthetho Wohulumeni Basekhaya: uMthetho Wezinhlelo Zikamasipala, wezi – 2000 (uMthetho uNo.32 wezi – 2000) ugunyaza umasipala ukuba unqume futhi ubuyise izimali, izinhlawulo noma izinkokhelo ezimisiwe maqondana nanoma yimuphi umsebenzi noma izinsiza zikamasipala, ngokunjalo nokubuyisa izinhlawulo zokuqoqwa kwemali nenzalo yanoma yiyiphi imali esilele ukukhokhwa.

NJENGALOKHU ngokwesigaba 74(1) soMthetho Wezinhlelo, kumele umkhandlu kamasipala wamukele futhi uqalise ukusebenza kwenqubomgomo eqondene nezinkokhelo ezimisiwe maqondana nokunquma izimali zezinsiza zikamasipala ezihlinzekwe ngumasipala noma ngokwenza izivumelwano zokuhlinzeka izinsiza okuhambelana nezihlinzeko zoMthetho Wezinhlelo Zikamasipala, uHulumeni Wasekhaya: uMthetho Wokulawulwa Kwezimali Zikamasipala, wezi-2003 (uMthetho uNo. 56 wezi-53) kanye nanoma yimuphi omunye umthetho osebenzayo.

NJENGALOKHU ngokwesigaba 75(1) soMthetho Wezinhlelo, kumele umkhandlu kamasipala wamukele imithetho kamasipala ezokwenza ukuba kuqaliswe

ukusebenza kanye nokuphoqelela ukusebenza kwenqubomgomo yawo yezinkokhelo ezimisiwe.

NJENGALOKHU ngokwesigaba 75(1) soMthetho Wezinhlelo, imithetho kamasipala eyamukeliwe ngokwesigatshana 75(1) ingahlukanisa ngokwemikhakha yabasebenzisi, abakweletayo, abahlinzeki misebenzi, izinsiza, amaqophelo ezinsiza kanye nezindawo inqobo nje lokho kwehlukahlukana kungadali ukubandlululwa okungafanelekile.

Lapha kukhishwa isaziso ngokwesigaba 13 soHulumeni Basekhaya: uMthetho Wezinhlelo, wezi-2000 (uMthetho uNo. 32 wezi-2000) sokuthi uMkhandlu kaMasipala waseMzimkhulu sewenze imithetho kamasipala njengalokhu kubalulwe lapha ngezansi:

MANJE YINGAKHO-KE kumiswe nguMasipala waseMzimkhulu kanje:

1. IZINCAZELO ZAMAGAMA

Kule mithetho kamasipala, ngaphandle uma ingqikithi ikhomba okunye-

- "UMasipala" kusho uMasipala waseMzimkhulu;
- "Inqubomgomo eqondene nezinkokhelo ezimisiwe" kusho inqubomgomo yezinkokhelo ezimisiweeyamukelwe nguMasipala ngokoMthetho Wezinhlelo kanye nale Mithetho kamasipala;
- "**UMthethosisekelo**" kusho uMthethosisekelo waseNingizimu Afrika, we-1996 (uMthetho uNo. 107 we-1996);
- "IMithetho kamasipala neNqubomgomo Yezokulawulwa kanye Nokuqoqwa Kwezikweletu" kusho iMithetho kaMasipalaneNqubomgomo Yezokulawulwa kanye Nokuqoqwa KwezikweletukaMasipala njengalokhu kuyalelwe yizigaba 96(b), 97 kanye no 98 zoMthetho Wezinhlelo;
- "**UMthetho Wezinhlelo**" kusho uMthetho Wezinhlelo Zikamasipalawezi-2000:uHulumeni Basekhaya, (uMthetho uNo. 32 wezi-2000).
- "Inkokhelo emisiwe" kusho izimali, izinhlawulo, noma nanoma yiziphi ezinye izinkokhelo ezimisiwe ezinqunywe nguMasipala maqondana nanoma yimuphi umsebenzi noma izinsiza ezihlinzekwe nguMasipala, ngaphandle kwentela enqunywe nguMasipala ngokoMthetho oqondene Nentela Yezakhiwo, wezi- 2004: UHulumeni wasekhaya: (uMthetho uNo. 6 wezi-2004).

2. UKWAMUKELWA KANYE NOKUQALISWA KOKUSEBENZA KWENQUBOMGOMOYEZINKOKHELO EZIMISIWE

- (a) Umasipala kumele wamukele futhi uqalise ukusebenza kwenqubomgomo yezinkokhelo ezimisiwe maqondana nokukhokhisa imali ngezinsiza zikamasipala ezihlinzekwe ngumasipala uqobo noma ngokwenza izivumelwano zokunikezelwa kwezinsiza, futhi ehambelana nezihlinzeko zoMthetho Wezinhlelo Zikamasipala, uMthetho Wokulawulwa Kwezimali Zikamasipala kanye nanoma yimuphi omunye umthetho osebenzayo.
- (b) Inqubomgomo yezinkokhelo ezimisiwe eyamukelwe ngokwesigatshana (1) kumele uMasipala uyibuyekeze njalo ngonyaka.
- (c) UMasipala awunalo angeke ube nelungelo lokunquma izinkokhelo ezimisiwe ezihlukile kulezo ezisemthethweni kunqubomgomo yezinkokhelo ezimisiwe.

3.OKUQUKETHWE YINQUBOMGOMO YEZINKOKHELO EZIMISIWE

- 3.1Inqubomgomo yezinkokhelo ezimisiwe kamasipala isebenza maqondana nazo zonke izinkokhelo ezimisiwe ezinqunywe ngumasipala .
- 3.2.Inqubomgomo yezinkokhelo ezimisiwe kumele iveze imigomo ebalulwe eMthethweni Wezinhlelo Zikamasipala, okuyile ethi
 - (a) abasebenzisi bezinsiza zikamasipala kumele baphathwe ngokulinganayo ngokwezinkokhelo ezimisiwe;
 - (b)Isamba umuntu ngamunye osebenzisa izinsiza zikamasipala okufanele asikhokhe kumele silingane nalokho kutshenziswa kwalezo zinsiza;
 - (j) Imindeni ehlwempu kumele ikwazi ukuthola okungenani izinsiza eziyisisekelo
 - ngokwezinkokhelo ezimisiwe ezifaka kuphela izindleko zokuzisebenzisa kanye nezokunakekelwa;
 - ngokwezinkokhelo ezimisiwe eziyisipesheli noma izinkokhelo ezimisiwe ezixhaswa nguhulumeni zokusetshenziswa ngokwezinga eliphansi kumbe ukusetshenziswa kwezinsiza noma izinga eliyisisekelo lezinsiza;
 - ngokwanoma yiyiphi enye indlela esobala noma ecashile yoxhaso lukahulumeni lwezinkokhelo ezimisiwe zemindeni ehlwempu;
 - (viii) Izinkokhelo ezimisiwe kumele ziveze izindleko ezihambelana ngokufanele nokunikezelwa kwezinsiza, kubandakanya izindleko zokwenziwa komsebenzi, ukusebenza, ukunakekelwa, ukwenganyelwa kanye nokufakwa kwezinye izinsiza ezintsha ngokunjalo nenhlawulo yenzalo;

- (ix) Izinkokhelo ezimisiwe kumele zihlelwe ngokwamazinga enza kube lula ukusimama kwezezimali zezinsiza ngokubheka ukuxhaswa okuvela kulabo abayimithombo ngale kophiko oluthintekayo;
- (x) Zingaba khona izihlinzeko ezimweni ezifanelekile zenhlawulo eyengeziwe maqondana nenkokhelo emisiwe yezinsiza;
- (xi) Zingenziwa izinhlinzeko zokukhuthaza ukuthuthukiswa komnotho wendawo ngokusebenzisa inkokhelo emisiwe eyisipesheli emikhakheni yabasebenzisi bamabhizinisi kanye nezimboni;
- (xii) Kumele kukhuthazwe ukusetshenziswa kwezinsiza ngokonga nangendlela efanelekile, ukusetshenziswa kwemfucuza ukuba yenze enye into ezosetshenziswa, kanye nangezinye izinhlosonggongi zezemvelo; futhi
- (xiii) Ubungako bokuxhaswa kwezinkokhelo ezimisiwe kwemindeni ehlwempu kanye neminye imikhakha yabazisebenzisayo kumele kudalulwe ngokucacile.

3.4 Inqubomgomo kamasipala yezinkokhelo ezimisiwe kumele

- (c) Ibalule indlela okubhekiswe kuyo esigatshaneni (2) ezoqaliswa ukusebenza;
- (d) Ibalule izizathu zokuhlukanisa, uma kukhona, phakathi kwemikhakha yabasebenzisi, abakweletayo, abahlinzeki msebenzi, izinsiza, iqophelo lezinsiza, indawo kanye nokunye, inqobo nje uma ukwahlukaniswa kungeke kwadala ukubandlululwa okungafanelekile; futhi
- (e) Ibandakanye nanoma yiziphi ezinye izindlela zokuphoqelela umthetho uMasipala ongafisa ukuzinquma ukwengeza kulezo eziqukethwe kwiNqubomgomo naseMthethweni kaMasipala oqondene Nokulawulwa kanye Nokuqoqwa Kwezikweletu.

4. AMANDLA JIKELELE OKUNQUMA NOKUKHOKHISA IZIMALI EZIKHOKHWAYO, IZINHLAWULO KANYE NEZINKOKHELO EZIMISIWE

4.1 UMasipala unegunya

- (c) Lokunquma kanye nokukhokhisa izimali ezikhokhwayo, izinhlawulo noma izinkokhelo ezimisiwe maqondana nanoma yimuphi umsebenzi noma izinsiza zikamasipala; kanye
- (d) Nelokukhokhisa izinhlawulo zokuqoqa imfucuza ngokunjalo nenzalo maqondana nanoma yiyiphi imali okumele ikhokhwe.
- 4.2 izinhlawulo zezimali ezikhokhwayo kanye nezinkokhelo ezimisiwe okubhekiswe kuko esigatshaneni (1) kunqunywa ngokwezinqumo ezigunyazwa ngumkhandlu kamasipala ngokwesekwa yivoti leningi lamalungu awo.
- 4.3 Emva kwesinqumo esiningwe ngokwesigatshana (2) sesigunyaziwe, imenenja kamasipala kumele, ngale kokuthandabuza

- (c) Yenze ukuba kukhonjiswe ngokusobala ikhophi yesinqumo okungenani isikhathi esiyizinsuku ezingama-30 ehholo ledolobha kanye nakwezinye izindawo ezingaphansi kukamasipala lapho umphakathi ukwazi ukufinyelela khona njengalokhu imenenja kamasipala inganquma;
- (d) Ishicilele isaziso ephephandabenielitholakala kuwo wonke umasipala.
- 4.4 Uma sekugunyazwe ngumkhandlu;
 - (i) ukuthi isingumo njengalokhu kuningwe esigatshaneni
- (ii) ukuthi ikhophi yesinqumo ikhona ukuze ihlolwe ngumphakathi ngesikhathi zokusebenza eHholo ledolobha nakwezinye izindawo ezibalulwe esazisweni; kanye (iii)nosuku lapho ukunqunywa lokho kuzoqala ukusebenza ngalo;kanye (c) nokudlulisela imininingwane okukhulunywa ngayo endimeni (b) emphakathini wendawo ngokuba kumenyezelwe emsakazweni osakaza endaweni kamasipala.
- 4.5 Imenenja kamasipala kumele ngokushesha ithumele ikhophi yesaziso okubhekiswe kuso esigatshaneni 3(b) kuNgqongqoshe Wesifundazwe Wezohulumeni Basekhaya othintekayo

5. UKUPHOQELEWA KOMTHETHO NGOKUSEBENZA KWENQUBOMGOMO YEZINKOKHELO EZIMISIWE

- 5.1INqubomgomo kaMasipala yenkokhelo ezimisiwe kuzophoqelelwa ukusebenza kwayo ngokusebenzisa
 - (a) Inqubomgomo kanye noMthetho kaMasipala eqondene Nokulawulwa kanye Nokuqoqwa Kwezikweletu; kanye
 - (b) nanoma yiziphi ezinye izindlela zokuqinisa umthetho ezibalulwe kunqubomgomo yezinkokhelo ezimisiwe.

6. UKWEDLULISELWA KWAMANDLA

- 6.(1) Kuncike kuMthethosisekelo kanye nokomthetho osebenza kuzwelonke nasesifundazweni, nanoma -
 - (a) yimaphi amandla,ngale kwamandla okukhulunwe ngawo esigabeni 160(2) soMthethosisekelo;
 - (c) yimuphi umsebenzi onikeziwe, ngokwalo Mthetho kaMasipala, kuMkhandlu noma yinoma yiluphi olunye uhlaka lwezepolitiki lukaMasipala, amakhansela esezikhundleni ngokwezepolitiki kumbe abasebenzi abangaphakathi esikhungweni, noma kubasebenzi abaqashwe nguMasipala.
- 6.(2) Ukunikezelwa kwamandla ngokwesigatshana (1) kumele kuqale ukusebenza ngokuhambelana nohlelo lokunikezelwa kwamandla olwamukelwe nguMkhandlu

ngokuhambelana nesigaba 59(1) soMthetho Wezinhlelo Zikamasipala: Uhulumeni Wasekhaya, wezi- 2000 (uMthetho uNo. 32 wezi- 2000), ngokwenqubo elandelwayo ebekwe esigabeni 59(2) salo Mthetho oshiwo."

- 6(3) Yinoma yikuphi ukunikezelwa kwamandla okuningwe kulesi sigaba kumele kurekhodwe oHlelweni Lokunikezelwa Kwamandla, okumele lube nemininingwane emaqondana
 - (d) nohlaka noma umuntu odlulisela amandla kumbeodlulisela amandla abedluliselwe kuye;
 - (e) nowamukela amandla adluliselwe kuye noma amandla adluliselwe kuye ngokade edluliselwe naye; kanye
 - (f) nemibandela ehambisana nokudluliselwa kwamandla noma ukudluliselwa kwamandla abedlulisiwe.

7.ISIHLOKO ESIFISHANE KANYE NOKUQALISA UKUSEBENZA KWALE MITHETHO KAMASIPALA

Lo Mthetho kamasipala ubizwa ngokuthi uMthetho kaMasipala waseMzimkhulu oqondene Nezinkokhelo Ezimisiwe, futhi uyoqala ukusebenza ngosuku oyoshicilelwa ngalo kuGazethi kaHulumeni noma njengalokhu kukhonjiswe ngenye indlela kulesi saziso.

MUNICIPAL NOTICE 56 OF 2017



RESOLUTION ON LEVYING PROPERTY RATES IN TERMS OF SECTION 14 OF THE LOCAL GOVERNMENT: MUNICIPAL PROPERTY RATES ACT, 2004. (ACT NO. 6 of 2004).

MUNICIPAL NOTICE NO: 13/2017 UMNGENI LOCAL MUNICIPALITY

RESOLUTION LEVYING PROPERTY RATES FOR THE FINANCIAL YEAR 1 JULY 2016 TO 30 JUNE 2018

Notice is hereby given in terms of section 14(1) and (2) of the Local Government: Municipal Property Rates Act, 2004; that the Council resolved by way of council resolution taken on **31 May 2017**, to levy the rates on property reflected in the schedule below with effect from 1 July 2017.

No	Category	Cent amount in the Rand rate	Ratios
		determined for the property	
		category	
1	Residential	0.0143	1:1
	- 30% for individual property owners who are over		
	60 years of age whose total monthly income does		
	not exceed R 11 500.00 p/m		
	- 30% for individual property owners who Are		
	disabled whose total monthly income does not		
	exceed R 11500.00 p/m - 20% for retirement village		
	- 70% for individual indigent property owners		
	- 70% for old age homes and nursing homes		
	- 82.5% for residential smallholdings		
2	Vacant Land Rural	0.0143	1:1
	The following rebates are applicable:		
	(i) 20% for vacant rural residential property		
3	Industrial Property	0.0143	1:1
4	Business and Commercial	0.0143	1:1

	30% for traffic control/police/fire/ambulance		
	30% for rural business and commercial		
5	Agricultural Property	0.00250	1:0:25
	The following rebates are applicable:		
	10% for an agricultural property owner who are over		
	60 years of age whose total monthly income does		
	not exceed R 11 500.00		
6	State Owned Property's	0.0178	1:1:25
	National monument will be exempt from paying rates		
7	Public Service Infrastructure (PSI)	0.00250	1:0:25
	property's		
8	Mining and Quarries	0.0143	1:1
9	Place of worship	Zero rated	
10	Public Benefit Organisation (PBO)	0.00250	1:0:25
	Subject to application and approved by the relevant		
	committee		
11	Education	0.00250	1:0:25
12	Bulk Development	0.0143	1:0:60

Full details of the Council resolution and rebates, reductions and exclusions specific to each category of owners of properties or owners of a specific category of properties as determined through criteria in the municipality's rates policy are available for inspection on the municipality's offices, website (www.umngeni.gov.za) and all public libraries.

NAME: MR HS BUTHELEZI

DESIGNATION: ACTING MUNICIPAL MANAGER

CNR OF DICK AND SOMMER STREET, HOWICK, 3290

TEL: 033 239 9200



UMNGENI MUNICIPALITY PROPERTY RATES BY-LAW

(uMngeni Local municipality), hereby, in terms of section 6 of the Local Government: Municipal Property Rates Act, 2004, has by way of **C**............ adopted the Municipality's Property Rates By-law set out hereunder.

PREAMBLE

WHEREAS section 229(1) of the Constitution requires a municipality to impose rates on property and surcharges on fees for the services provided by or on behalf of the municipality.

AND WHEREAS section 13 of the Municipal Systems Act read with section 162 of the Constitution require a municipality to promulgate municipal by-laws by publishing them in the gazette of the relevant province.

AND WHEREAS section 6 of the Local Government: Municipal Property Rates Act, 2004 requires a municipality to adopt by-laws to give effect to the implementation of its property rates policy; the by-laws may differentiate between the different categories of properties and different categories of owners of properties liable for the payment of rates;

NOW THEREFORE BE IT ENACTED by the Council of the uMngeni Local Municipality, as follows:

1. **DEFINITIONS**

In this by-law, any word or expression to which a meaning has been assigned in the Local Government: Municipal Property Rates Act, 2004 (Act No. 6 of 2004), shall bear the same meaning unless the context indicates otherwise.

'Municipality' means (uMngeni Local Municipality);

'Property Rates Act' means the Local Government: Municipal Property Rates Act, 2004 (Act No 6 of 2004);

'Rates Policy' means the policy on the levying of rates on ratable properties of the (uMngeni Local Municipality), contemplated in chapter 2 of the Municipal Property Rates Act.

2. OBJECTS

The object of this by-law is to give effect to the implementation of the Rates Policy as contemplated in section 6 of the Municipal Property Rates Act.

3. ADOPTION AND IMPLEMENTATION OF RATES POLICY

- 3.1. The Municipality shall adopt and implement its Rates Policy consistent with the Municipal Property Rates Act on the levying of rates on ratable property within the jurisdiction of the municipality; and
- **3.2.** The Municipality shall not be entitled to levy rates other than in terms of its Rates Policy.

4. CONTENTS OF A RATE POLICY

The Rates Policy shall, inter alia:

- 4.1. Apply to all rates levied by the Municipality pursuant to the adoption of its Annual Budget;
- 4.2. Comply with the requirements for:
 - 4.2.1. The adoption and contents of a rates policy specified in section 3 of the Act;
 - 4.2.2. The process of community participation specified in section 4 of the Act; and
 - 4.2.3. The annual review of a Rates Policy specified in section 5 of the Act.
- 4.3. Provide for principles, criteria and implementation measures that are consistent with the Municipal Property Rates Act for the levying of rates which the Council may adopt; and
- 4.4. Provide for enforcement mechanisms that are consistent with the Municipal Property Rates Act and the Local Government: Municipal Systems Act, 2000 (Act No. 32 of 2000).

5. ENFORCEMENT OF THE RATES POLICY

The Municipality's Rates Policy shall be enforced through the Credit Control and Debt Collection Policy and any further enforcement mechanisms stipulated in the Act and the Municipality's Rates Policy.

6. SHORT TITLE AND COMMENCEMENT

This By-law is called the Municipal Property Rates By-law, and takes effect on 1 July 2017.

MUNICIPAL NOTICE NO 13/2017

FINAL TARIFFS: 2017 / 2018 FINANCIAL YEAR

Notice is hereby given in terms of Section 75A (3) (b) of the Local Government: Municipal Systems Act (Act 32 of 2000), that uMngeni Municipal Council by Resolution taken on 31 May 2017 resolved to amend the following tariffs as indicated:

1. Refuse Removal Tariffs

(a) Domestic Consumers Free up to total market value per property of R200 000.

Consumers/Ratepayers with property values in excess of

R200 000 will have a monthly charge of R65.11

(b) Commercial Consumers R121.57 per 120*l* bin per month

(One collection per week)

(c) Government Institutions R108.07 per bin 120l per month

(One collection per week)

Sectional title complexes that collect and transport domestic refuse to the landfill site for disposal must make application in writing to the Municipal Manager in order to qualify for reduced refuse removal tariffs subject to all necessary criteria being met.

The above tariff excludes Vat.

2. Electricity Tariffs

Domestic Consumers High on Conventional Meters

BLOCK 1: 0 – 50 Kwh 84c/kwh
BLOCK 2: 51 - 350 Kwh 105c/kwh
BLOCK 3: 351 – 600 Kwh 143c/kwh
BLOCK 4: 601 and above 172c/kwh

Basic Charge R132 per month

Any domestic consumer in excess of 60 amps will attract the charge of R25.04 per amp per month

These tariffs are applicable in respect of all accounts rendered from 1 July 2017 irrespective of when meter readings were taken

Domestic Consumers Low on Prepaid Meters

BLOCK 1: 0 – 50 kwh 85c/kwh BLOCK 2: 51 - 350 kwh 110c/kwh BLOCK 3: 351 – 600 kwh 148c/kwh

Domestic Consumers High on Prepaid Meters

BLOCK 1: 0 – 50 kwh 86c/kwh BLOCK 2: 51 - 350 kwh 110c/kwh BLOCK 3: 351 – 600 kwh 148c/kwh
BLOCK 4: 601 and above 175c/kwh

Commercial Consumers on Conventional Meters

Per kwh 99c/kwh

Basic Charge R25.04 per amp per month

Basic Charge commercial R 1502.40 /month

These tariffs are applicable in respect of all accounts rendered from 1 July 2017 irrespective of when meter readings were taken.

Commercial Consumers on Prepaid Meters

Demand charge 179.75/kva

3. Deposits

(a) Domestic Consumers:

Electricity R1887.03

(a) All Other Consumers:

Electricity: Minimum deposit of R 6635.58 but will be

Based on 2 months consumption.

4. Final Meter Reading Fees

(a) Domestic Consumers: R 107.80 per reading on request

(b) All Other Consumers: R 209.60 per reading

5. Testing of Meters

(a) Domestic meters: R 1 484.00 per meter (b) Commercial meters: R 2 332 per meter

The above tariff excludes Vat.

ELECTRICITY - STANDARD CONNECTIONS

Electricity: (Conventional & Prepaid) R7476.40 per connection.

Electricity (Convention to Pre-paid normal meter) R1200.00 per connection

Electricity: (Conversion to Pre-paid) R 778.54 per connection

(The standard conversion tariff applies to indigent applicants only and the application must

Be made for a 20 amp circuit breaker or lower)

Domestic Circuit Breaker upgrades

R1437.31 per change

Any other Circuit Breaker upgrades are at cost plus 10 %

ELECTRICITY - OTHER CONNECTIONS

All other electricity connections, beyond the above standard connection are at cost + 20%.

Conversion from conventional to prepaid above 20 amps is at cost + 20%.

All new electricity, water and sewerage connections are made to the boundary of the property and not the dwelling, depending on the technical considerations.

The above tariff excludes Vat.

8. Disconnection/Reconnection and Tamper Fees

Electricity: Disconnection/Reconnection fee R 463.28

Electricity:

1st OffenceR2994.392nd OffenceR4192.153rd OffenceProsecution.

The above tariff excludes Vat.

9. <u>Library Membership Fees</u>

Adults R116.80 per annum Children (under 18) R73.64 per annum

The above tariff excludes Vat.

10. Clearance Certificates and Property Valuation Certificates & Objections

- (a) Issuing of Clearance Certificates R203.39 per certificate.
- (b) Issuing of Property Valuation Certificates R 124.30 per certificate
- (c) Lodging of Objections: R340.00 per objection for Residential and Non-Residential Properties

R680.00 per objection for Agricultural Properties

Refundable if objection is upheld

(d) Lodging of Appeals: R850.00 per appeal for all properties. Refundable is the appeal is upheld by the Valuations Appeals Board

The above tariff excludes Vat.

11. Building Plan Fees

Minor Works and Internal R179.66

Alterations not affecting the floor area.

New Buildings, erection or additions:

(a) For first 20m² R 116.19
 (b) For 21m² - 50² R194.03
 (c) For 51m² - 90m² R287.46

(d) For 91m² and above. R 1293.58 per 10m²

or part thereof save for a 50% reduction on bone fide

farming structures utilized for farming purposes in

excess 91m².

(e) Approval in principle 30% of Building Plan Fee.

(f) Swimming Pools R263.51
 (g) Drainage charge R263.51
 (h) Petrol, Diesel & Gas R275.48

(i) Temporary Buildings R190.44 for each 50m² or

part thereof.

(j) Pre-cast Concrete Boundary walls R 177.74

not adjacent to a road boundary but exceeding 1,8 meters in height shall require the submission of an application with sketch plan.

(k) Pre-cast Concrete Boundary walls1/2% of the Value of the R129.36

adjacent to a road exceeding fence - Minimum

1,5 meters in height are subject

to the submission of application

forms and building plans.

(I) Hoarding Fees:

Deposit per frontage of 10m² or

part thereof R2455.39

Rental per frontage of 10m² or

part thereof R 113.79

(m) Encroachments

Balconies not used for living

purposes or business purposes. R 82.65 per 10m²

or part thereof.

Balconies 75% enclosed and

attached to business premises R200.02 per 10m²

and not used or part thereof

For business purposes.

Balconies used for licensed R874.12 per 10m² business purposes. or part thereof.

Verandah's R 85.04 per annum

Servitudes and Reserves R135.35 per annum per 10m or part thereof.

12. Town Planning Fees

(a) Subdivision

- Urban (1-5 Subs)	R 5084.82
- Urban (6-10 Subs)	R 5627.20
- Urban (Above 10 Subs)	R 6666.76
- Rural (1-5 Subs)	R 7367.34
- Rural (6-10 Subs)	R 8743.63
- Rural (Above 10 Subs)	R 9943.65
	D 0770 70

(b) Subdivision and Consolidation R 6779.76 Consolidation R 5084.82

(c) Special Consent

- Self contained unit with advertising	R 3615.87
- Self contained unit without advertising	R 1468.95
- Other Applications	R 4971.82

(d) Rezoning

- less than 1 ha	R 5084.82
- 1 ha but less than 5 ha	R 5627.20
- 5 ha but less than 10 ha	R 6666.76

- 1

0 ha and above	R 8135.71
(e) Extension of Scheme	R 5084.82

Development Outside Scheme

- 1 ha to 5 ha R 5536.80

- 6 ha to 10 ha R 6101.78

- 10 ha and above R 6666.76

(f) Alteration, Suspension and Removal of restrictive

Conditions of title or conditions of establishment R 4915.33

If an applicant for any application is responsible for the advertising, circulation and postage, the appli fee will be R 1599 plus VAT per application

(g) Closure of Roads/Open Spaces R 5197.82 (h) Amend, Phasing, or Cancellation of layouts R 5197.82 (g) Extension of scheme R 5084.82

(i) Enforcement

- Spot Fines - Any Illegal Use R 1468.95 - Thereafter per day R 706.23 (j) Spot Fine - Prohibited Use R 1468.95 R 718.66

- Thereafter per day

(h) Other Fines:

- Fines as per section 75 and 89

of the PDA As per court order - Additional penalties in accordance with section 76: As per court order - Section 89 Civil Penalties 10 - 100% of value of illegal building

Construction etc.

The above tariff excludes Vat.

13. Photocopies/Plotting Charges:

Copies made by scholars R 0,78 A4 Photocopy per page R 1, 25 A3 Photocopy per page R 2,45

R2.10

R62.88

A1 G.I.S. print per page	R	4, 84
A4 Plotting costs	R	10, 96
A3 Plotting costs	R	36.17
A2 Plotting costs	R	54.08
A1 Plotting costs	R	96.12
A0 Plotting costs	R	197.63
AO+Plotting costs	R	210.55
CD Plotting costs	R	80.25
Digital Copies	R	44.91
Wide format Photocopying/plotting Charges		
A0 size	R3	7.92
A1 size	R2	6.95
A2 size	R1	4.97

The above tariff excludes Vat

14. Landfill Site Tariffs

A3 size

CD Plotting

1.		The tariff for the disposal of refuse at the Curry's Post Landfill Site;-	
	a)	General domestic refuse, inert trade refuse, per 250kg or part thereof.	R45.04
	b)	Mixed refuse (garden, domestic, trade refuse, including builder's rubble)	R45.04
		per 250kg or part thereof.	
	c)	Industrial sludges, subject to agreement and approval by the Landfill	R194.17
		Manager per 250kg or part thereof.	
	d)	Builder's rubble and excavated material per 250kg or part thereof;	R14.70
	e)	Bulk food waste and condemned food per 250kg or part thereof;	R42.01
	f)	Garden refuse, per 250kg or part thereof;	R14.70
	g)	Finely divided excavated material with the maximum stone content of 10%	R6.77
		And maximum stone size of 100mm per 250kg or part thereof;	
	h)	Sawdust and woodwaste, per 250kg or part thereof;	R68.61
	Pro	ovided that no charge shall be payable for the disposal of :-	
		i. Garden refuse by bona fide households where such refuse is conveyed	R0.00
		Motor cars, trailers with a normal capacity not greater than 0.5 tonne and	
		Light delivery vehicles with a normal capacity not greater than 1 tonne and	

Deposited in the garden refuse containers.

- ii. Builder's rubble by bona fide householders and casual builders where such R0.00 Rubble is conveyed in vehicles with a nominal capacity not greater than 1 Tonne and deposited in the demarcated area on the Landfill site.
- iii. Garden refuse by bona fide householders where such refuse is conveyed R0.00
 In vehicles with a normal capacity not greater than 1 tonne and deposited
 In the demarcated area on the Landfill site.
- iv. Soil, ash and sand which the Landfill Site Manager has agreed in advance R0.00
 Is suitable cover material, delivered in trucks of minimum 5 tonne capacity
- 2. Tariff for the voluntary weighing of vehicles (per vehicle). R37.17
- That parking of a vehicle, trailer or container be not more than 8 hours at the
 R411.84
 Curry's Post Landfill Site, or on the road reserve adjacent to the site for each 8
 Hour period (per unit).
- Building Rubble: deposit payable when submitting a building plan for approval R1,384.73
 And refundable upon proof of disposal on the Landfill site.
- Illegal dumping: a collection and disposal fee per 1.75m3 container load for R1366.88
 Refuse or rubble dumped on a road verge in front or next to a property.
- Florescent tubes complete tubes to be deposited in specialised containers R89.15
 Located in the recycling area. Per 250kg or part thereof.

15. Hall Hire Charges:

HOWICK WEST HALL

1. Profit-making / commercial functions such as Banquet, Theatre and the likes:

	TARIFFS
(a) MAIN HALL Charge per 5 hour session:	
	R 2400.00
Deposit:	R 2400.00
TOTAL	R 4800.00

	TARIFFS
(b) Side Hall Charge per 5 hour session:	R 1200.00
Deposit:	R 1800.00
TOTAL	R 3000.00

	TARIFFS
© Main and Side Hall	R 2400.00
Charge per 5 hour session:	
Deposit:	R 2400.00
TOTAL:	R 4800.00

2. For activities relating to Elections:

	TARIFFS
(a) Main Hall Charge per 5 hour session:	
	R 2400.00
Deposit:	R 2400.00
TOTAL:	R 4800.00

	TARIFFS
(b) Side Hall Charge per 5 hour session:	R 1200.00
Deposit:	R 1800.00
TOTAL	R3000.00
	TARIFFS
(c) Main and Side Hall	R 2400.00
Charge per 5 hour session:	

Deposit:	R 2400.00
TOTAL:	R 4800.00

3. Fundraising, sporting, religious, political and cultural, and education functions: Preparation Time R451.98 per session

	TARIFFS
(a) Main Hall Charge per 5 hour session:	R 1200.00
Deposit:	R 1200.00
TOTAL:	R 2400.00

	TARIFFS
(b) Side Hall	R 750.00
Charge per hour session:	
Deposit:	R 750.00
TOTAL:	R 1500.00

	TARIFFS
(c) Main and Side Hall	R 1800.00
Charge per 5 hour session:	
Deposit:	R 1800.00
TOTAL:	R 3600.00

4. Social functions such as Weddings, Receptions, Parties, Choir performance and the likes: Preparation Time R451.98per session

	TARIFFS
(a) Main Hall Charge per 5 hour session:	R 1800.00

Deposit:	R 1800.00
TOTAL:	R 3600.00

	TARIFFS
(b) Side Hall Charge per 5 hour session:	R 1300.00
Deposit:	R 1700.00
TOTAL	R 3000.00

	TARIFFS
(c) Main and Side Hall	R 1900.00
Charge per 5 hour session:	
Deposit:	R 1900.00
TOTAL:	R 3800.00

HILTON HALL

1. Profit-making / commercial functions such as Banquets, Theatre and the likes: Preparation time R282.49per session

	TARIFFS
(a) Main Hall Charge per 5 hour session:	R 1900.00
Deposit:	R 1900.00
TOTAL:	R 3800.00

	TARIFFS
(b) Verandah only Charge per 5 hour session:	R 1200.00
Deposit:	R 1900.00

TOTAL	R 3100.00

	TARIFFS
(c) Main Hall and Verandah Charge per 5 hour session	R 1200.00
Deposit:	R 1900.00
TOTAL:	R 3100.00

2. For activities relating to Elections:

	TARIFFS
(a) Main Hall	R 1800.00
Charge per 5 hour session:	R 1800.00
Deposit:	
TOTAL:	R 3600.00

	TARIFFS
(a) Verandah only Charge per 5 hour session:	R1200.00
Deposit:	R 1900.00
TOTAL:	R3100.00

	TARIFFS
© Main Hall and Verandah	R 2700.00
Charge per 5 hour session:	
Deposit:	R 2700.00
TOTAL:	R 5400.00

3. Fundraising, sporting, religious, political and cultural, and education functions:

Preparations time R338.99 per session

	TARIFFS
(a) Main Hall Charge per 5 hour session:	R700.00
Deposit:	R700.00
TOTAL:	R 1400.00

	TARIFFS
(b) Verandah only Charge per 5 hour session:	R 700.00
Deposit:	R 700.00
TOTAL:	R 1400.00

	TARIFFS
(c) Main Hall and Verandah	R 1200.00
Charge per 5 hour session:	
Deposit:	R 1200.00
TOTAL:	R 2400.00

4. Social functions such as Weddings, Receptions, Parties, Choir Performances and the likes: Preparation time R 225.99 per session

	TARIFFS
(a) Main Hall Charge per 5 hour session:	R 1800.00
Deposit:	R 1800.00
TOTAL:	R 3600.00

	TARIFFS
(b) Verandah only	R 750.00

Charge per 5 hour session:	
Deposit:	R 1800.00
TOTAL:	R 2300.00

	TARIFFS
(c) Main Hall and Verandah	R 1800.00
Charge per 5 hour session:	
Deposit:	R 1800.00
TOTAL:	R 3600.00

MPOPHOMENI HALL AND YOUTH THEATRE

1. Profit-making / commercial functions such as Banquets, Theatre and the likes:

	TARIFFS
(a) Main Hall Charge per hour session:	R 1300.00
Deposit:	R 1300.00
TOTAL:	R2600.00

2. For activities relating to elections:

TARIFFS

(a) Main Hall Charge per 5 hour session:	R1300.00
Deposit:	R1300.00
TOTAL:	R2600.00

3. Fundraising, sporting, religious, political and cultural, and educational functions:

	TARIFFS
(a) Main Hall	R 750.00
Charge per 5 hour session:	
Deposit:	R 1300.00
TOTAL:	R 2050.00

4. Social functions such as Weddings, Receptions, Parties, Choir Performances and the likes: Preparation time R225.99per session

	TARIFFS
(a) Main Hall Charge per 5 hour session:	R 1300.00
Deposit:	R 1300.00
TOTAL:	R 2600.00

HOWICK SOUTH HALL

1. Profit-making / commercial functions such as Banquets, Theatre and the likes:

TARIFFS

(b) Main Hall Charge per 5 hour session:	R 750.00
Deposit:	R 750.00
TOTAL:	R 1500.00

2. For activities relating to Elections: Preparation time R113.00 per session

	TARIFFS
(a) Main Hall Charge per 5 hour session:	R 650.00
Deposit:	R 650.00
TOTAL:	R 1300.00

3. Fundraising, sporting, religious, political and cultural, and educational functions: Preparation time R113.00per session

	TARIFFS
(a) Main Hall Charge per 5 hour session:	R 650.00
Deposit:	R 650.00
TOTAL:	R1300.00

4. Social functions such as Weddings, Receptions, Parties, Choir Performances and the likes: Preparation time R225.99 per session

	TARIFFS
(a) Main Hall Charge per 5 hour session:	R 650.00
Deposit:	R 650.00
TOTAL:	R 1300.00

KWA-MEVANA HALL

5. Profit-making / commercial functions such as Banquets, Theatre and the likes:

	TARIFFS
(b) Main Hall Charge per hour session:	R 1300.00
Deposit:	R 1300.00
TOTAL:	R 2600.00

6. For activities relating to elections:

	TARIFFS
(b) Main Hall Charge per 5 hour session:	R1300.00
Deposit:	R1300.00
TOTAL:	R2600.00

7. Fundraising, sporting, religious, political and cultural, and educational functions:

	TARIFFS
(b) Main Hall	R 750.00
Charge per 5 hour session	
Deposit:	R 1300.00
TOTAL:	R 2050.00

8. Social functions such as Weddings, Receptions, Parties, Choir Performances and the likes: Preparation time R282.49 per session

	TARIFFS
(c) Main Hall Charge per 5 hour session:	R 1300.00
Deposit:	R 1300.00
TOTAL:	R 2600.00

LIDGETON HALL

9. Profit-making / commercial functions such as Banquets, Theatre and the likes:

	TARIFFS
(c) Main Hall Charge per hour session:	R 1300.00
Deposit:	R 1300.00
TOTAL:	R 2600.00

10. For activities relating to elections:

	TARIFFS
(c) Main Hall Charge per 5 hour session:	R 1300.00
Deposit:	R 1300.00
TOTAL:	R 2600.00

11. Fundraising, sporting, religious, political and cultural, and educational functions:

	TARIFFS
(d) Main Hall Charge per 5	R 750.00
hour session	
11001 30331011	
Deposit:	R 1300.00
TOTAL:	R 2050.00
101712.	11200.00
1	

12. Social functions such as Weddings, Receptions, Parties, Choir Performances and the likes: Preparation time R282.49 per session

	TARIFFS
(d) Main Hall Charge per 5 hour session:	R 1300.00

Deposit:	R 1300.00
TOTAL:	R 2600.00

13. Fees for the use of the Dorris Robbins Room at the Howick Library:

(a) Promotion of culture i.e. Book discussions, art evaluation or educational instruction Free

(b) Religious services and charitable institutions (c) Commercial undertakings R 239.55 per session R 419.22 per session

These fees are per session. Morning session 8am to 12 noon and afternoon session 1pm to 5 pm

NOTE: (i) Functions of Provincial and National acclaimed artists are NOT covered on these tariffs as written requests will have to be made to the Municipality.

(ii) A cancellation fee of 15% of the hire charge will be applicable should the booking be cancelled one month before the event. Should a request for cancellation be received at any time 2 weeks prior to the date of the event, the hire charge or deposit will be forfeited.

16. Animal Pound Charges

(a) Transport of animal by LDV or Truck - R6,35 per Kilometer per animal

(b) Veterinary Services rendered - Cost plus 10%

(c) Pound Fees/Holding Fees - Large Animals e.g. Cattle R107.80 per day

- Small Animals e.g. Sheep R71.87 per day

(d) Administration Fee - R203.39 per animal

17. uMngeni Municipality Sports Complex

Field 1

Ad-hoc day Activities	Deposit	=	R1920.72
	Charge	=	R 299.44
Ad-hoc Night Activities	Deposit	=	R1920.72
	Charge	=	R 479.10 /hr
Season Bookings Day	Deposit	=	R3118.69

		Charge p/da	ay =	R 107.80
	Season Booking Night	Deposit	=	R3118.69 /Season
		Charge p/ni	ight =	R 263.28/hr
2.	Field 2			
	Ad – hoc Day	Deposit	=	R1920.93
		Charge	=	R 107.80
	Ad-hoc Night	Deposit	=	R1920.93
		Charge	=	R 107.80/hr
	Season Booking Day	Deposit	=	R3118.69/Season
		Charge	=	R 59.89/Day
	Season Booking Night	Deposit	=	R3118.69/Season
		Charge	=	R 83.85/hr
3.	Indoor Centre			
	Ad-hoc (Lights Day & Night	Deposit	=	R1920.93
		Charge	=	R 192.09/hr
	Season Booking	Deposit	=	R3118.69
		Charge	=	R 192.09/hr
4.	Bar and Restaurant			
	Electricity	= As	metered	
	Water	= As	metered	
	Lease	= As	per Bid	
	Deposit	= R1	0180.94/yea	r
	Maintenance	= Cle	ean entire gra	and stand facility
	Admin responsibility	= Re	port to Munic	cipality on users monthly

5. Gym

Electricity = As metered

Water = As metered

Lease = As per Bid

Deposit = R10180.94/year

Maintenance = Clean entire Indoor Centre

Admin Responsibilities = Report to Municipality on users monthly

18. Ranking and Transport Permit Fees

1.1 Minibus Taxi

R 286.20 per annum plus R53.00 Application fee non refundable

1.2 Buses (GVM greater than 3500kg)

R159.00 per annum plus R53.00 application non refundable

1.3 Metered Taxi (Less than 5 seats)

R159.00 per annum plus R53.00 application fee non refundable

1.4 Tour and Transport Vehicles

R265.00 per annum plus R 53 application fee non refundable

1.5 Scholar Transport Vehicles

R 265.00 per annum plus R53.00 application non refundable

1.6 Lost and Renewal

50% of initial fee plus R53.00 application fee non refundable

1.7 Replacement permit R318.00

Interest on all arrear accounts will be charged at the rate of 1% per month and any part of a month s considered as a full month.

The date on which this notice will be first displayed on the municipal notice board is 01 June 2017.

These tariffs will come into operation on 1 July 2017.

Mr SH Buthelezi

Acting Municipal Manager, uMngeni Municipality

P O Box 5

HOWICK

3290



ASSESSMENT OF GENERAL RATES FOR 2017/ 2018

MUNICIPAL NOTICE NO: 14/2017

ASSESSMENT OF GENERAL RATES FOR 2017/2018

Notice is hereby given in terms of Section 14 of the Local Government: Municipal Property Rates Act No 6 of 2004, that by Resolution taken 31 May 2017 the Council of uMngeni Municipality has resolved to determine the rates payable on all ratable property within the area of uMngeni Municipality for the financial year 1 July 2017 to 30 June 2018 at 1.43 cents in the rand on the market value of the property as stated in the valuation roll.

All rebates and exemptions are contained in the Rates Policy and may in certain instances be applied to the rate as assessed above.

General:

- 1. Rates will be payable monthly in twelve (12) equal installments with the first installment payable on 31 July 2017 and the last installment payable on the 30 June 2018.
- 2. The date on which the determination of rates came into operation is 01 July 2017.
- 3. Any rates remaining unpaid for a period longer than 3 months will be subject to legal action to be instituted to recover the arrear amount.
- 4. Any rates that are not paid on the due date will be subject to interest at the rate of 1% per month or part thereof.
- 5. A collection fee of 10% will not be raised on the amount outstanding on 28 February 2018.
- 6. The date on which the notice was first displayed on the Municipal Notice Board is 01 June 2017.
- 7. This notice is also available on uMngeni Municipality's website www.umngeni.gov.za
- 8. Pensioner and disability rebate will be granted to qualifying persons whose income doesn't exceed R 11 500.00 per month.
- 9. The municipality will grant 1.5% discount on early payment to all customers

Mr SH BUTHELEZI ACTING MUNICIPAL MANAGER PO BOX 5 HOWICK 3290

MUNICIPAL NOTICE 57 OF 2017

PUBLIC NOTICE CALLING FOR INSPECTION OF THIRD SUPPLEMENTARY VALUATION ROLL WITH REFERENCE TO THE VALUATION ROLL 2015 - 2019 AND LODGING OF OBJECTIONS

Notice is hereby given in terms of Section 49(1)(a)(i), read with Section 78(2), of the Local Government Municipal Property Rates Act, of 2004 (Act No. 6 of 2004), hereinafter referred to as the "Act", that the third supplementary valuation roll is open for public inspection at the office of the Chief Financial Officer, Cnr Mahatma Gandhi and Gizenga Streets, KwaDukuza, 4450 from 07h45 to 16h15 and at Website www.kwadukuza.gov.za

An invitation is hereby made in terms of Section 49(1)(a)(ii) of the Act that any owner of property or other person who so desires should lodge an objection with the Municipal Manager in respect of any matter reflected in, or omitted from, the valuation roll by 17 July 2017.

Attention is specifically drawn to the fact that in terms of Section 50(2) of the Act an objection must be in relation to a specific individual property and not against the valuation roll as such.

The form for the lodging of objection is obtainable at the following addresses:

Justice Mpanza Building, Cnr Mahatma Gandhi and Gizenga Streets, KwaDukuza, and 1 Basil Hulett Drive, Salt Rock from 07h45 to 16h15. The completed forms must be returned to the following address: Municipal Manager, KwaDukuza Municipality, P O Box 72, KwaDukuza, 4450

For enquiries please contact 032 4375500.

	
MUNICIPAL MANAGER	Date

MUNICIPAL NOTICE 58 OF 2017

KWADUKUZA MUNICIPALITY

LEVYING OF RATES 2017/18

Notification in terms of Section 14 (2) of the Local Government Municipality Property Rates Act No. 6 of 2004

Notice is hereby given that the following resolutions have been taken by the Kwadukuza Municipality, in terms of Sections 17 and 24 of the Municipal Finance Management Act No 56 of 2003, read with Section 14 (1) of the Local Government: Municipal Property Rates Act No. 6 of 2004.

Determination Of Rates

In terms of the Draft Rates Policy 2017/2018 (separate item tabled to Council) the Municipality may levy different rates for different categories of properties. The rating structure for 2017/2018 financial year is proposed as follows:

0.686 cents in the Rand on the market value in respect of residential properties (including bed and breakfast establishments consisting of three bedrooms or less), and property categories not stated hereunder.

0.752 cents in the Rand on the market value in respect of residential properties used for commercial purposes (including bed and breakfast establishments comprising more than 3 bedrooms, apartment and villa establishments, and guesthouses of up to six rooms).

0.172 cents in the Rand on the market value in respect of agricultural properties and public service infrastructure properties.

2.122 cents in the Rand on the market value in respect of industrial, business and commercial properties, vacant properties, public benefit organisations, properties owned by an organ of state and used for public service purposes, and properties used for worship.

1.912 cents in the Rand on the market value in respect of guesthouses of more than 6 rooms.

An additional 0.36 cents in the Rand on the market value in respect of commercial properties situated within the Special Rating Area as designated by Council

That, in respect of improved residential properties, in addition to the statutory reduction of R15 000, a further reduction of R85 000 is approved for property values exceeding R130 000. Persons owning improved residential property with a rateable value of R130 000 and below will be not be liable for the payment of rates.

That improved residential property with a rateable value of R130 000 and below, owned by registered indigent beneficiaries be exempt from the calculation of rates.

That the first R50 000 of all vacant residential properties owned by registered indigent beneficiaries be exempt from the calculation of rates

The first 30% of all Public Service Infrastructure (PSI) properties be exempt from the calculation of rates.

Exemptions, Rebates And Reductions

In terms of qualifying criteria set out in the rates policy of the Council, the 2017/18 rates be subject to the following exemptions, rebates and reductions:

A general rebate, applicable in the 2017/2018 financial year only, in respect of all categories of properties, excluding properties in receipt of developers' rebates: 6%

The following shall apply after deduction of the general rebate:

Pensioners and Disability Grantees rebates:

Applicants under the age of 65 years: 25%

Applicants between 65 and 75 years : 30% Applicants older than 75 years : 35%

Agricultural properties: 50%

Rebate: child headed households: 100%

Excluded Services Rebate: 15%

Places of worship: 100%

Public benefit organizations: 100%

Land reform beneficiaries 100%

State land: 100%

Developers incentives (commercial), general rebate not applicable:

100% rebate: Year 1 90% rebate: Year 2 80% rebate: Year 3 70% rebate: Year 4 60% rebate: Year 5

No Incentive: From year 6 onwards

<u>Developers incentives (residential)</u>, <u>applicable in respect of existing service level agreements only, general rebate not applicable:</u>

100% rebate: Year 1 100% rebate: Year 2 90% rebate: Year 3 80% rebate: Year 4 70% rebate: Year 5 60% rebate: Year 6 50% rebate: Year 7

No Incentive: From year 8 onwards

60% rebate in respect of the following PSI properties (phasing out of rates):

National, provincial or other public roads on which goods, services or labour move across a municipal boundary;

Water or sewer pipes, ducts or other conduits, dams, water supply reservoirs, water treatment plants or water pumps forming part of a water or sewer; and

Railway lines forming part of a national railway system.

Date Of Operation Of Determination Of Rates

This determination comes into operation on 01 July 2017.

Final Date For Payment Of Rates:

Annual payment of rates: The final date for the payment of annual rates be fixed at 29 September 2017. Interest and administration charges will be raised in terms of Council's Credit Control Policy and Tariff of Charges. Any capital rates outstanding as at 30 November 2017 will be subject to an administration charge of 10% as stipulated in Council's Credit Control Policy and Tariff of Charges.

Monthly rates payments: The rates may be paid in 11 (eleven) equal instalments with the first instalment payable on or before the last municipal working day of August 2017. Thereafter each monthly instalment must be paid on or before the last working day of each month and provided that interest will accrue at 15.5% per annum in terms of Council's Credit Control Policy and Tariff of Charges if an instalment is not paid by the last working day of the month. Any capital rates outstanding as at 30 June 2018 will be subject to an administration charge of 10% as stipulated in Council's Credit Control Policy and Tariff of Charges.

Council will by special arrangement with individual property owners agree that rates be paid annually. Application to pay rates on an annual basis must be completed by 14 July 2017.

N J Mdakane

Municipal Manager

Municipal Offices

14 Albert Luthuli Street

P O Box 72

Kwadukuza

4450

Printed by and obtainable from the Government Printer, Bosman Street, Private Bag X85, Pretoria, 0001. Contact Centre Tel: 012-748 6200. eMail: info.egazette@gpw.gov.za Publications: Tel: (012) 748 6053, 748 6061, 748 6065