

KwaZulu-Natal Province KwaZulu-Natal Provinsie

Isifundazwe saKwaZulu-Natali

# Provincial Gazette • Provinsiale Koerant • Igazethi Yesifundazwe


(Registered at the post office as a newspaper) • (As 'n nuusblad by die poskantoor geregistreer) (Irejistiwee njengephephandaba eposihhovisi)

## PIETERMARITZBURG

Vol. 11

10 AUGUST 2017 10 AUGUSTUS 2017 10 KUNCWABA 2017 No. 1866

PART1 OF 2



## **IMPORTANT NOTICE:**

The Government Printing Works will not be held responsible for any errors that might occur due to the submission of incomplete / incorrect / illegible copy.

NO FUTURE QUERIES WILL BE HANDLED IN CONNECTION WITH THE ABOVE.

### CONTENTS

		Gazette	Page
		No.	No.
	<b>PROVINCIAL NOTICES • PROVINSIALE KENNISGEWINGS</b>		
84	Kwazulu-Natal Land Administration and Immovable Asset management Act (2/2014: Intention to Expropriate portions of various properties	1866	11
84	KwaZulu-Natal Wet op Grondadministrasie en die Bestuur van Onroerende Bates (2/2014): Voorneme om gedeeltes van verskeie eiendomme te onteien	1866	13
85 85	National Road Traffic Act (93/1996): Appointment of a new registering authority with effect from 1 June 2017 Nasionale Padverkeerswet (93/1996): Aanstelling van 'n nuwe registrasie-owerheid met ingang vanaf 1	1866	16
	Junie 2017	1866	17
86	KwaZulu-Natal Land Administration and Immovable Asset Management Act (2/2014): Notice of the expropriation of portions of various properties	1866	18
86	KwaZulu-Natal Wet op Grondadministrasie en die Bestuur van Onroerende Bates (2/2014): Kennis van die onteiening van gedeeltes van verskeie eiendomme	1866	20
42	Road Carrier Permits: KwaZulu-Natal	1866	24
	MUNICIPAL NOTICES • MUNISIPALE KENNISGEWINGS		
106 107	Municipal Finance Management Act (56/2003): Umvoti Municipality: Assessment of Rates 2017/2018 Mongoma Municipality: Final budget and Medium Term Revenue & Expenditure Framework for 2017/18	1866	130
	term	1866	133



# LIST OF TARIFF RATES FOR PUBLICATION OF NOTICES COMMENCEMENT: 1 APRIL 2016

## NATIONAL AND PROVINCIAL

Notice sizes for National, Provincial & Tender gazettes 1/4, 2/4, 3/4, 4/4 per page. Notices submitted will be charged at R1000 per full page, pro-rated based on the above categories.

Pricing for National, Provincial - Variable Priced Notices						
Notice Type	Page Space	New Price (R)				
Ordinary National, Provincial	1/4 - Quarter Page	250.00				
Ordinary National, Provincial	2/4 - Half Page	500.00				
Ordinary National, Provincial	3/4 - Three Quarter Page	750.00				
Ordinary National, Provincial	4/4 - Full Page	1000.00				

## **EXTRA-ORDINARY**

All Extra-ordinary National and Provincial gazette notices are non-standard notices and attract a variable price based on the number of pages submitted.

The pricing structure for National and Provincial notices which are submitted as **Extra ordinary submissions** will be charged at **R3000** per page.

The **Government Printing Works** (**GPW**) has established rules for submitting notices in line with its electronic notice processing system, which requires the use of electronic *Adobe* Forms. Please ensure that you adhere to these guidelines when completing and submitting your notice submission.

## **CLOSING TIMES FOR ACCEPTANCE OF NOTICES**

- 1. The *Government Gazette* and *Government Tender Bulletin* are weekly publications that are published on Fridays and the closing time for the acceptance of notices is strictly applied according to the scheduled time for each gazette.
- 2. Please refer to the Submission Notice Deadline schedule in the table below. This schedule is also published online on the Government Printing works website <u>www.gpwonline.co.za</u>

All re-submissions will be subject to the standard cut-off times. **All notices received after the closing time will be rejected**.

Government Gazette Type	Publication Frequency	Publication Date	Submission Deadline	Cancellations Deadline
National Gazette	Weekly	Friday	Friday 15h00 for next Friday	Tuesday, 15h00 - 3 days prior to publication
Regulation Gazette	Weekly	Friday	Friday 15h00, to be published the following Friday	Tuesday, 15h00 - 3 days prior to publication
Petrol Price Gazette	As required	First Wednesday of the month	One week before publication	3 days prior to publication
Road Carrier Permits	Weekly	Friday	Thursday 15h00, to be published the following Friday	3 days prior to publication
Unclaimed Monies (justice, labour or lawyers)	January / As required 2 per year	Any	15 January / As required	3 days prior to publication
Parliament (acts, white paper, green paper)	As required	Any		3 days prior to publication
Manuals	As required	Any	None	None
State of Budget (National Treasury)	Monthly	Any	7 days prior to publication	3 days prior to publication
Legal Gazettes A, B and C	Weekly	Friday	One week before publication	Tuesday, 15h00 - 3 days prior to publication
Tender Bulletin	Weekly	Friday	Friday 15h00 for next Friday	Tuesday, 15h00 - 3 days prior to publication
Gauteng	Weekly	Wednesday	Two weeks before publication	3 days after submission deadline
Eastern Cape	Weekly	Monday	One week before publication	3 days prior to publication
Northern Cape	Weekly	Monday	One week before publication	3 days prior to publication
North West	Weekly	Tuesday	One week before publication	3 days prior to publication
KwaZulu-Natal	Weekly	Thursday	One week before publication	3 days prior to publication
Limpopo	Weekly	Friday	One week before publication	3 days prior to publication
Mpumalanga	Weekly	Friday	One week before publication	3 days prior to publication
Gauteng Liquor License Gazette	Monthly	Wednesday before the First Friday of the month	Two weeks before publication	3 days after submission deadline
Northern Cape Liquor License Gazette	Monthly	First Friday of the month	Two weeks before publication	3 days after submission deadline
National Liquor License Gazette	Monthly	First Friday of the month	Two weeks before publication	3 days after submission deadline
Mpumalanga Liquor License Gazette	2 per month	Second & Fourth Friday	One week before	3 days prior to publication

### EXTRAORDINARY GAZETTES

3. *Extraordinary Gazettes* can have only one publication date. If multiple publications of an *Extraordinary Gazette* are required, a separate Z95/Z95Prov *Adobe* Forms for each publication date must be submitted.

### **NOTICE SUBMISSION PROCESS**

- 4. Download the latest *Adobe* form, for the relevant notice to be placed, from the **Government Printing Works** website <u>www.gpwonline.co.za</u>.
- 5. The *Adobe* form needs to be completed electronically using *Adobe Acrobat / Acrobat Reader*. Only electronically completed *Adobe* forms will be accepted. No printed, handwritten and/or scanned *Adobe* forms will be accepted.
- 6. The completed electronic *Adobe* form has to be submitted via email to <u>submit.egazette@gpw.gov.za</u>. The form needs to be submitted in its original electronic *Adobe* format to enable the system to extract the completed information from the form for placement in the publication.
- 7. Every notice submitted **must** be accompanied by an official **GPW** quotation. This must be obtained from the *eGazette* Contact Centre.
- 8. Each notice submission should be sent as a single email. The email **must** contain **all documentation relating to a particular notice submission**.
  - 8.1. Each of the following documents must be attached to the email as a separate attachment:
    - 8.1.1. An electronically completed Adobe form, specific to the type of notice that is to be placed.
      - 8.1.1.1. For National *Government Gazette* or *Provincial Gazette* notices, the notices must be accompanied by an electronic Z95 or Z95Prov *Adobe* form
      - 8.1.1.2. The notice content (body copy) **MUST** be a separate attachment.
    - 8.1.2. A copy of the official **Government Printing Works** quotation you received for your notice . (*Please see Quotation section below for further details*)
    - 8.1.3. A valid and legible Proof of Payment / Purchase Order: **Government Printing Works** account customer must include a copy of their Purchase Order. **Non-Government Printing Works** account customer needs to submit the proof of payment for the notice
    - 8.1.4. Where separate notice content is applicable (Z95, Z95 Prov and TForm 3, it should **also** be attached as a separate attachment. (*Please see the Copy Section below, for the specifications*).
    - 8.1.5. Any additional notice information if applicable.
- 9. The electronic *Adobe* form will be taken as the primary source for the notice information to be published. Instructions that are on the email body or covering letter that contradicts the notice form content will not be considered. The information submitted on the electronic *Adobe* form will be published as-is.
- 10. To avoid duplicated publication of the same notice and double billing, Please submit your notice ONLY ONCE.
- 11. Notices brought to **GPW** by "walk-in" customers on electronic media can only be submitted in *Adobe* electronic form format. All "walk-in" customers with notices that are not on electronic *Adobe* forms will be routed to the Contact Centre where they will be assisted to complete the forms in the required format.
- 12. Should a customer submit a bulk submission of hard copy notices delivered by a messenger on behalf of any organisation e.g. newspaper publisher, the messenger will be referred back to the sender as the submission does not adhere to the submission rules.

### QUOTATIONS

- 13. Quotations are valid until the next tariff change.
  - 13.1. Take note: GPW's annual tariff increase takes place on 1 April therefore any quotations issued, accepted and submitted for publication up to 31 March will keep the old tariff. For notices to be published from 1 April, a quotation must be obtained from GPW with the new tariffs. Where a tariff increase is implemented during the year, GPW endeavours to provide customers with 30 days' notice of such changes.
- 14. Each quotation has a unique number.
- 15. Form Content notices must be emailed to the eGazette Contact Centre for a quotation.
  - 15.1. The *Adobe* form supplied is uploaded by the Contact Centre Agent and the system automatically calculates the cost of your notice based on the layout/format of the content supplied.
  - 15.2. It is critical that these *Adobe* Forms are completed correctly and adhere to the guidelines as stipulated by **GPW**.

### 16. APPLICABLE ONLY TO GPW ACCOUNT HOLDERS:

- 16.1. GPW Account Customers must provide a valid GPW account number to obtain a quotation.
- 16.2. Accounts for **GPW** account customers **must** be active with sufficient credit to transact with **GPW** to submit notices.
  - 16.2.1. If you are unsure about or need to resolve the status of your account, please contact the GPW Finance Department prior to submitting your notices. (If the account status is not resolved prior to submission of your notice, the notice will be failed during the process).

### 17. APPLICABLE ONLY TO CASH CUSTOMERS:

- 17.1. Cash customers doing **bulk payments** must use a **single email address** in order to use the **same proof of payment** for submitting multiple notices.
- 18. The responsibility lies with you, the customer, to ensure that the payment made for your notice(s) to be published is sufficient to cover the cost of the notice(s).
- 19. Each quotation will be associated with one proof of payment / purchase order / cash receipt.
  - 19.1. This means that the quotation number can only be used once to make a payment.

## COPY (SEPARATE NOTICE CONTENT DOCUMENT)

- 20. Where the copy is part of a separate attachment document for Z95, Z95Prov and TForm03
  - 20.1. Copy of notices must be supplied in a separate document and may not constitute part of any covering letter, purchase order, proof of payment or other attached documents.

The content document should contain only one notice. (You may include the different translations of the same notice in the same document).

20.2. The notice should be set on an A4 page, with margins and fonts set as follows:

Page size = A4 Portrait with page margins: Top = 40mm, LH/RH = 16mm, Bottom = 40mm; Use font size: Arial or Helvetica 10pt with 11pt line spacing;

Page size = A4 Landscape with page margins: Top = 16mm, LH/RH = 40mm, Bottom = 16mm; Use font size: Arial or Helvetica 10pt with 11pt line spacing;

## CANCELLATIONS

- 21. Cancellation of notice submissions are accepted by GPW according to the deadlines stated in the table above in point 2. Non-compliance to these deadlines will result in your request being failed. Please pay special attention to the different deadlines for each gazette. Please note that any notices cancelled after the cancellation deadline will be published and charged at full cost.
- 22. Requests for cancellation must be sent by the original sender of the notice and must accompanied by the relevant notice reference number (N-) in the email body.

### **A**MENDMENTS TO NOTICES

23. With effect from 01 October 2015, **GPW** will not longer accept amendments to notices. The cancellation process will need to be followed according to the deadline and a new notice submitted thereafter for the next available publication date.

## REJECTIONS

- 24. All notices not meeting the submission rules will be rejected to the customer to be corrected and resubmitted. Assistance will be available through the Contact Centre should help be required when completing the forms. (012-748 6200 or email info.egazette@gpw.gov.za). Reasons for rejections include the following:
  - 24.1. Incorrectly completed forms and notices submitted in the wrong format, will be rejected.
  - 24.2. Any notice submissions not on the correct Adobe electronic form, will be rejected.
  - 24.3. Any notice submissions not accompanied by the proof of payment / purchase order will be rejected and the notice will not be processed.
  - 24.4. Any submissions or re-submissions that miss the submission cut-off times will be rejected to the customer. The Notice needs to be re-submitted with a new publication date.

### **A**PPROVAL OF NOTICES

- 25. Any notices other than legal notices are subject to the approval of the Government Printer, who may refuse acceptance or further publication of any notice.
- 26. No amendments will be accepted in respect to separate notice content that was sent with a Z95 or Z95Prov notice submissions. The copy of notice in layout format (previously known as proof-out) is only provided where requested, for Advertiser to see the notice in final Gazette layout. Should they find that the information submitted was incorrect, they should request for a notice cancellation and resubmit the corrected notice, subject to standard submission deadlines. The cancellation is also subject to the stages in the publishing process, i.e. If cancellation is received when production (printing process) has commenced, then the notice cannot be cancelled.

### **GOVERNMENT PRINTER INDEMNIFIED AGAINST LIABILITY**

- 27. The Government Printer will assume no liability in respect of-
  - 27.1. any delay in the publication of a notice or publication of such notice on any date other than that stipulated by the advertiser;
  - 27.2. erroneous classification of a notice, or the placement of such notice in any section or under any heading other than the section or heading stipulated by the advertiser;
  - 27.3. any editing, revision, omission, typographical errors or errors resulting from faint or indistinct copy.

### LIABILITY OF ADVERTISER

28. Advertisers will be held liable for any compensation and costs arising from any action which may be instituted against the Government Printer in consequence of the publication of any notice.

## **C**USTOMER INQUIRIES

Many of our customers request immediate feedback/confirmation of notice placement in the gazette from our Contact Centre once they have submitted their notice – While **GPW** deems it one of their highest priorities and responsibilities to provide customers with this requested feedback and the best service at all times, we are only able to do so once we have started processing your notice submission.

**GPW** has a 2-working day turnaround time for processing notices received according to the business rules and deadline submissions.

Please keep this in mind when making inquiries about your notice submission at the Contact Centre.

- 29. Requests for information, quotations and inquiries must be sent to the Contact Centre ONLY.
- 30. Requests for Quotations (RFQs) should be received by the Contact Centre at least **2 working days** before the submission deadline for that specific publication.

### **PAYMENT OF COST**

- 31. The Request for Quotation for placement of the notice should be sent to the Gazette Contact Centre as indicated above, prior to submission of notice for advertising.
- 32. Payment should then be made, or Purchase Order prepared based on the received quotation, prior to the submission of the notice for advertising as these documents i.e. proof of payment or Purchase order will be required as part of the notice submission, as indicated earlier.
- 33. Every proof of payment must have a valid **GPW** quotation number as a reference on the proof of payment document.
- 34. Where there is any doubt about the cost of publication of a notice, and in the case of copy, an enquiry, accompanied by the relevant copy, should be addressed to the Gazette Contact Centre, **Government Printing Works**, Private Bag X85, Pretoria, 0001 email: <u>info.egazette@gpw.gov.za</u> before publication.
- 35. Overpayment resulting from miscalculation on the part of the advertiser of the cost of publication of a notice will not be refunded, unless the advertiser furnishes adequate reasons why such miscalculation occurred. In the event of underpayments, the difference will be recovered from the advertiser, and future notice(s) will not be published until such time as the full cost of such publication has been duly paid in cash or electronic funds transfer into the **Government Printing Works** banking account.
- 36. In the event of a notice being cancelled, a refund will be made only if no cost regarding the placing of the notice has been incurred by the **Government Printing Works**.
- 37. The **Government Printing Works** reserves the right to levy an additional charge in cases where notices, the cost of which has been calculated in accordance with the List of Fixed Tariff Rates, are subsequently found to be excessively lengthy or to contain overmuch or complicated tabulation.

## **PROOF OF PUBLICATION**

- 38. Copies of any of the *Government Gazette* or *Provincial Gazette* can be downloaded from the **Government Printing Works** website <u>www.gpwonline.co.za</u> free of charge, should a proof of publication be required.
- 39. Printed copies may be ordered from the Publications department at the ruling price. The **Government Printing Works** will assume no liability for any failure to post or for any delay in despatching of such *Government Gazette*(s).

## **GOVERNMENT PRINTING WORKS CONTACT INFORMATION**

Physical Address:	Postal Address:	GPW Banking Details:		
Government Printing Works	Private Bag X85	Bank: ABSA Bosman Street		
149 Bosman Street	Pretoria	Account No.: 405 7114 016		
Pretoria	0001	Branch Code: 632-005		
For Gazette and Notice submissi	ons: Gazette Submissions:	E-mail: submit.egazette@gpw.gov.za		
For queries and quotations, cont	act: Gazette Contact Centre:	E-mail: info.egazette@gpw.gov.za		
		Tel: 012-748 6200		
Contact person for subscribers:	Mrs M. Toka:	E-mail: subscriptions@gpw.gov.za		
		Tel: 012-748-6066 / 6060 / 6058		
		Fax: 012-323-9574		

## PROVINCIAL NOTICES • PROVINSIALE KENNISGEWINGS

### **PROVINCIAL NOTICE 84 OF 2017**

### NOTICE IN TERMS OF SECTION 9(1) OF THE KWAZULU-NATAL LAND ADMINISTRATION AND IMMOVABLE ASSET MANAGEMENT ACT, 2014 (ACT NO. 2 OF 2014)

KINDLY TAKE NOTE that the Member of the Executive Council for Human Settlements and Public Works of KwaZulu-Natal, (hereinafter referred to as the "MEC"), hereby gives notice in terms of section 9(1) of the KwaZulu-Natal Land Administration and Immovable Asset Management Act, 2014 (Act No. 2 of 2014), (hereinafter referred to as "the Act"), of the intention to expropriate portions of the properties fully described below in the schedule, as contemplated in terms of the provisions of section 8 of the Act;

No.	Property	Total Extent	Approximate	Deed of Transfer	Rights	Zoning	Operations
	Descriptions	of Property	Extent to be Expropriated	Number			
1.	Portion 4 of the Farm Lot 272 Empangeni No. 12922	212, 6833 ha	5, 3306 ha	3790/2014	Nil	Undetermined (Outside Scheme)	Nil
2.	Remainder of Lot 272 Empangeni No. 12922	268, 3746 ha	12, 0273 ha	3282/1994	Nil	Undetermined (Outside Scheme)	Nil
3.	Ellingham No. 11478	249, 2479 ha	4, 5726 ha	7790/1995	Nil	Undetermined (Outside Scheme)	Nit
4.	The Farm Bella Vista No. 16560	178, 1565 ha	6, 0567 ha	43918/2014	Nil	Undetermined (Outside Scheme)	Nil
5.	Portion 1 of Lot 241 Empangeni No. 11058	2, 4399 ha	403 m²	1859/1931	Nil	Undetermined (Outside Scheme)	Nil
6.	Portion 2 of the Farm Prospect Estate No. 10974	4, 0472 ha	1, 1410 ha	1050/1953	Nil	Undetermined (Outside Scheme)	Nil
7.	The Remainder of the Farm Prospect Estate No. 10974	212, 4026 ha	5, 8793 ha	10633/1968	Nil	Undetermined (Outside Scheme)	Nil
8.	Portion 5 of the Farm Piccadilly No. 10985	53, 1461 ha	6 630 m²	43918/2014	Nil	Undetermined (Outside Scheme)	Nil

AND FURTHER TAKE NOTE that if you are intending to claim compensation as a result of the expropriation you are invited to enter into negotiations with the MEC in this regard;

AND FURTHER TAKE NOTE that your attention is drawn to the provisions of section 9(5)(a) which provide that -

"An expropriation referred to in subsection (4) takes effect immediately on publication of the notice in the Gazette even though compensation payable in respect of such property has not been finally determined or paid.".

Written representations or submissions by interested parties in regard to the Intended expropriation can be made within thirty (30) days of the publication of this notice to the Head: Transport at the address hereunder for my consideration.

An Expropriation Plan depicting the **approximate extent** of the expropriation on the affected property is available for inspection during office hours at the address provided below and a copy will be made available on request.

### Contact details:

Head: Transport Private Bag X9043 PIETERMARITZBURG 3200

Telephonic Enquiries:	Mr L
Tel. No.:	(033
Fax No.:	(033
Reference:	P25

. Dikwayo 3) 355 0087 3) 345 8673 53

MR R PILLAY, MPL 10/07/17 Member of the Executive Council of the Province of KwaZulu-Natal responsible for Human Settlements and Public Works

### **PROVINSIALE KENNISGEWING 84 VAN 2017**

### KENNISGEWING INGEVOLGE ARTIKEL 9(1) VAN DIE KWAZULU-NATAL WET OP GRONDADMINISTRASIE EN DIE BESTUUR VAN ONROERENDE BATES, 2014 (WET NO. 2 VAN 2014)

NEEM ASSEBLIEF KENNIS dat die Lid van die Uitvoerende Raad vir Menslike Nedersettings en Openbare Werke van KwaZulu-Natal, (hierna verwys na as "die LUR"), hiermee kennis gee ingevolge artikel 9(1) van die KwaZulu-Natal Wet op Grondadministrasie en die Bestuur van Onroerende Bates, 2014 (Wet No. 2 van 2014), (hierna verwys na as "die Wet"), van die voorneme om gedeeltes van die eiendomme soos hieronder beskryf te onteien, soos bedoel ingevolge die bepalings van artikel 8 van die Wet;

No.	Eiendomsbeskrywing	Totale	Geraamde	Transportakte No.	Regte	Sonering	Bedrywe
		Omvang van Eiendom	Omvang om Onteien te word				
1.	Gedeelte 4 van die Plaas Perseel 272 Empangeni No. 12922	212, 6833 ha	5, 3306 ha	3790/2014	Geen	Onbepaald (Buite Skema)	Geen
2.	Restant van Perseel 272 Empangeni No. 12922	268, 3746 ha	12, 0273 ha	3282/1994	Geen	Onbepaald (Buite Skema)	Geen
3.	Ellingham No. 11478	249, 2479 ha	4, 5726 ha	7790/1995	Geen	Onbepaald (Buite Skema)	Geen
4.	Die Plaas Bella Vista No. 16560	178, 1565 ha	6, 0567 ha	43918/2014	Geen	Onbepaald (Buite Skema)	Geen
5.	Gedeelte 1 van Perseel 241 Empangeni No. 11058	2, 4399 ha	403 m²	1859/1931	Geen	Onbepaald (Buite Skema)	Geen
6.	Gedeelte 2 van die Plaas Prospect Landgoed No. 10974	4, 0472 ha	1, 1410 ha	1050/1953	Geen	Onbepaald (Buite Skema)	Geen
7.	Die Restant van die Plaas Prospect Landgoed No. 10974	212, 4026 ha	5, 8793 ha	10633/1968	Geen	Onbepaald (Buite Skema)	Geen
8.	Gedeelte 5 van die Plaas Piccadilly No. 10985	53, 1461 ha	6 630 m²	43918/2014	Geen	Onbepaald (Buite Skema)	Geen

EN NEEM VERDER KENNIS dat indien u van voorneme is om vergoeding te eis as gevolg van die onteiening, u uitgenooi word om in hierdie verband met die LUR in onderhandeling te tree;

EN NEEM VERDER KENNIS dat u aandag gevestig word op die bepalings van artikel 9(5)(a) wat bepaal dat -

"'n Onteiening vermeld in subartikel (4) is onmiddellik van krag by publikasie van die kennisgewing in die Koerant al is vergoeding verskuldig met betrekking tot sodanige eiendom nie finaal bepaal of betaal nie.".

Skriftelike vertoë of voorleggings met betrekking tot die voorgenome onteiening kan deur belanghebbende partye gemaak word binne dertig (30) dae na publikasie van hierdie kennisgewing aan die Hoof: Vervoer by die onderstaande adres vir my oorweging.

'n Onteieningsplan wat die geraamde omvang van die onteiening op die geraakte eiendom beskryf is tydens kantoorure by die onderstaande adres beskikbaar vir inspeksie en 'n afskrif sal op versoek beskikbaar gemaak word.

### Kontakbesonderhede:

Hoof: Vervoer Privaatsak X9043 PIETERMARITZBURG 3200

Telefoniese Navrae:	Mnr L Dikwayo
Telno.:	(033) 355 0087
Faksno.:	(033) 345 8673
Verwysing:	P253

Alm MNR R PILLAY, LPW

10/2/17

Lid van die Uitvoerende Raad van die Provinsie van KwaZulu-Natal verantwoordelik vir Menslike Nedersettings en Openbare Werke

### ISAZISO NGOKWESIGABA 9(1) SOMTHETHO WOKUPHATHWA KOMHLABA NEMPAHLA ENGENAKUSUSWA WAKWAZULU-NATALI, 2014 (UMTHETHO NO. 2 KA 2014)

UYAZISWA ukuthi iLungu loMkhandlu oPhethe elibhekele ezokuHlaliswa kwaBantu nemiSebenzi yoMphakathi KwaZulu-Natali (ngemuva kwalokhu elizobizwa "ngeLungu loMkhandlu oPhethe"), ngalokhu likhipha isaziso ngokwesigaba 9(1) soMthetho wokuPhathwa koMhlaba neMpahla eNgenakususwa waKwaZulu-Natali, 2014 (uMthetho No. 2 ka 2014) (ngemuva kwalokhu ozobizwa "ngoMthetho"), ngenhloso yalo yokudla lo mhlaba ochazwe ngezansi, njengoba kuhlongozwe ngokwezinhlinzeko zesigaba 8 soMthetho;

No.	Ukuchazwa koMhlaba	Ububanzi boMhlaba	Ubungako bomhlaba ozodliwa	Inombolo yeTayitela lokuDluliswa koMhlaba	Unala malungelo	Uklanywelwe lokhu	lmisebenzi eqhutshwa kuwona
1.	INgxenye 4 yePulazi kwiSiza 272 eMpangeni No. 12922	212, 6833 wamahektha	5, 3306 wamahektha	3790/2014	Awekho	Akunqunyiwe (akukho ohlelweni)	Ayikho
2.	INsalela yeSiza 272 eMpangeni No. 12922	268, 3746 wamahektha	12, 0273 wamahektha	3282/1994	Awekho	Akunqunyiwe (akukho ohlelweni)	Ayikho
3.	I-Ellingham No. 11478	249, 2479 wamahektha	4, 5726 wamahektha	7790/1995	Awekho	Akunqunyiwe (akukho ohlelweni)	Ayikho
4.	lpulazi i-Bella Vista No. 16560	178, 1565 wamahektha	6, 0567 wamahektha	43918/2014	Awekho	Akunqunyiwe (akukho ohlelweni)	Ayikho
5.	INgxenye 1 yeSiza 241 eMpangeni No. 11058	2, 4399 wamahektha	403 m²	1859/1931	Awekho	Akunqunyiwe akukho ohlelweni)	Ayikho
6.	INgxenye 2 yePulazi i-Prospect Estate No. 10974	4, 0472 wamahektha	1, 1410 wamahektha	1050/1953	Awekho	Akunqunyiwe (akukho ohlelweni)	Ayikho
7.	INsalela yePulazi i- Prospect Estate No. 10974	212, 4026 wamahektha	5, 8793 wamahektha	10633/1968	Awekho	Akunqunyiwe (akukho ohlelweni)	Ayikho
8.	INgxenye 5 yepulazi i-Piccadily No. 10985	53, 1461 wamahektha	6 630 m²	43918/2014	Awekho	Akunqunyiwe (akukho ohlelweni)	Ayikho

FUTHI UYAZISWA ukuthi uma uhlose ukufuna inkokhelo ngenxa yokudliwa komhlaba uyamenywa ukuba uxoxisane neLungu loMkhandlu oPhethe mayelana nalokhu;

FUTHI UYANXUSWA ukuthi ubheke izinhlinzeko zesigaba 9(5)(a) ezihlinzeka ngokuthi -

"Noma yikuphi ukudliwa komhlaba okukhulunywe ngakho kwisigatshana (4) kuyokwenzeka ngokushesha ngemuva kokushicilelwa kwesaziso nakuba inkokhelo eyokhishwa mayelana nalowo mhlaba ingakanqunywa noma ingakakhokhwa.".

Izethulo ezibhalwe phansi mayelana nalokhu kudliwa komhlaba okuhlongozwayo zingenziwa ezinsukwini ezingamashumi amathathu (30) kushicilelwe lesi saziso zibhekiswe kwiNhloko yoMnyango wezokuThutha kuleli kheli elingezansi ukuze zicutshungulwe.

Ipulani yoMhlaba ozoDliwa ekhombisa ubungako bomhlaba ozodliwa emhlabeni othintekayo iyatholakala ukuze ihlolwe ngesikhathi somsebenzi ekheleni elihlinzekwe ngezansi futhi ikhophi iyatholakala uma kwenziwe isicelo.

### Imininingwane yokuxhumana:

INhloko yoMnyango wezokuThutha Private Bag X9043 PIETERMARITZBURG 3200

Imibuzo ngocingo: Ucingo: Ifeksi: Inombolo yefayela: Mnuz. L Dikwayo (033) 355 0087 (033) 345 8673 P253

MNU. R PILLAY 19/7/12-iLungu loMkhandlu oPhethe esiFundazweni saKwaZulu-Natali

elibhekele ezokuHlaliswa kwaBantu nemiSebenzi yoMphakathi

### **PROVINCIAL NOTICE 85 OF 2017**

### DEPARTMENT OF TRANSPORT

NATIONAL ROAD TRAFFIC ACT, 1996 (ACT NO. 93 OF 1996): APPOINTMENT OF A NEW REGISTERING AUTHORITY

The Member of the Executive Council responsible for Transport in the Province of KwaZulu-Natal has, in terms of section 3(1) of the National Road Traffic Act, 1996 (Act No. 93 of 1996), declared Umhlabuyalinga Municipality as a registering authority, with effect from 1 June 2017.

This gazette is also available free online at www.gpwonline.co.za

## PROVINSIALE KENNISGEWING 85 VAN 2017

### DEPARTEMENT VAN VERVOER

### NASIONALE PADVERKEERSWET, 1996 (WET NO. 93 VAN 1996): AANSTELLING VAN 'N NUWE REGISTRASIE-OWERHEID

Die Lid van die Uitvoerende Raad verantwoordelik vir Vervoer in die Provinsie van KwaZulu-Natal het, ingevolge artikel 3(1) van die Nasionale Padverkeerswet, 1996 (Wet No. 93 van 1996), Umhlabuyalinga Munisipaliteit as 'n registrasie-owerheid verklaar, met ingang vanaf 1 Junie 2017.

BYLAE Umhlabuyalinga Munisipaliteit Hoofweg 3973

### UMNYANGO WEZOKUTHUTHA

## UMTHETHO KAZWELONKE WOKUHAMBA KWEZIMOTO EMGWAQENI, 1996 (UMTHETHO NO. 93 KA 1996): UKUQOKWA KWESIKHUNGO ESISHA SOKUBHALISA IZIMOTO

ILungu loMkhandlu oPhethe elibhekele ezokuThutha esiFundazweni saKwaZulu-Natali, ngokwesigaba 3(1) soMthetho kaZwelonke wokuHamba kweziMoto eMgwaqeni, 1996 (uMthetho No. 93 ka 1996), limemezela uMasipala waKwaMhlabuyalingana njengesiKhungo sokubhalisa izimoto, kusukela ngosuku lomhla lu-1 kuNhlangulana 2017.

UHLELO uMhlabuyalingana Municipality Main Road 3973

### **PROVINCIAL NOTICE 86 OF 2017**

### NOTICE IN TERMS OF SECTION 9(4)(a) OF THE KWAZULU-NATAL LAND ADMINISTRATION AND IMMOVABLE ASSET MANAGEMENT ACT, 2014 (ACT NO. 2 OF 2014)

KINDLY TAKE NOTE that the Member of the Executive Council for Human Settlements and Public Works of KwaZulu-Natal, (hereinafter referred to as "the MEC"), hereby gives notice in terms of section 9(4)(a) of the KwaZulu-Natal Land Administration and Immovable Asset Management Act, 2014 (Act No. 2 of 2014), (hereinafter referred to as "the Act"), of the expropriation of portions of the properties fully described below in the Schedule, as contemplated in terms of the provisions of section 8 of the Act;

No.	Property Description	Total Extent of Property	Approximate Extent to be Expropriated	Deed Transfer Number	Rights	Zoning	Operations
1.	Portion 24 of the Farm Grassmere No. 8729	5, 0345 ha	4 993 m²	22951/2000	Nil	Undetermined (Outside Scheme)	Nil
2.	Portion 2 of the Farm Bushyvales No. 8619	6, 3849 ha	5 124 m²	10923/2002	Nil	Undetermined (Outside Scheme)	Nil
3.	Portion 15 of the Farm Grassmere No. 8729	9, 1718 ha	1 642 m²	22951/2000	Nil	Undetermined (Outside Scheme)	Nil
4.	Portion 3 of the Farm Bushyvales No. 15277	44, 0003 ha	7 547 m²	14065/1995	Nil	Undetermined (Outside Scheme)	Nil
5.	Portion 5 of the Farm Bushyvales No. 15277	63, 7648 ha	3 294 m²	14063/1995	Nil	Undetermined (Outside Scheme)	Nil
6.	Remainder of Portion 2 of the Farm Southbroom No. 13471	64, 4198 ha	8 900 m²	36106/2001	Nil	Undetermined (Outside Scheme)	Nil
7.	Remainder of the Farm Bushyvales No. 15277	175,3994 ha	2, 2190 ha	14066/1995	Nil	Undetermined (Outside Scheme)	Nil
8.	The Remainder of the Farm Peckham No. 15278	98, 4076 ha	2 085 m²	36106/2001	Nil	Undetermined (Outside Scheme)	Nil
9.	Portion 4 of the Farm Bushyvales No. 15277	142, 3770 ha	8, 7684 ha	36106/2001	Nil	Undetermined (Outside Scheme)	Nil

#### SCHEDULE

AND FURTHER TAKE NOTE that if you are intending to claim compensation as a result of the expropriation, you are invited to enter into negotiations with the MEC in this regard;

AND FURTHER TAKE NOTE that your attention is drawn to the provisions of section 9(5)(a) which provide that --

"An expropriation referred to in subsection (4) takes effect immediately on publication of the notice in the Gazette even though compensation payable in respect of such property has not been finally determined or paid.".

An Expropriation Plan depicting the **approximate extent** of the expropriation on the affected property is available for inspection during office hours at the address provided below and a copy will be made available on request.

### Contact details:

Head: Transport Private Bag X9043 PIETERMARITZBURG 3200 Telephonic Enquiries: Tel. No.: Fax No.: Mr L Dikwayo (033) 355 0087 (033) 345 8673

MRR PILLAY, MPL 14/07/17

Member of the Executive Council of the Province of KwaZulu-Natal responsible for Human Settlements and Public Works

### **PROVINSIALE KENNISGEWING 86 VAN 2017**

### KENNISGEWING INGEVOLGE ARTIKEL 9(4)(a) VAN DIE KWAZULU-NATAL WET OP GRONDADMINISTRASIE EN DIE BESTUUR VAN ONROERENDE BATES, 2014 (WET NO. 2 VAN 2014)

NEEM ASSEBLIEF KENNIS dat die Lid van die Uitvoerende Raad vir Menslike Nedersettings en Openbare Werke van KwaZulu-Natal, (hierna verwys na as "die LUR"), hiermee kennis gee ingevolge artikel 9(4)(a) van die KwaZulu-Natal Wet op Grondadministrasie en die Bestuur van Onroerende Bates, 2014 (Wet No. 2 van 2014), (hierna verwys na as "die Wet"), van die onteiening van gedeeltes van die eiendomme soos omskryf in die Bylae hieraan, soos bedoel ingevolge die bepalings van artikel 8 van die Wet;

No.	Beskrywing van Eiendom	Algehele Omvang van Eiendom	Beraamde Omvang van Onteiening	Nommer van Transportakte	Regte	Sonering	Bedrywig hede
1.	Gedeelte 24 van die Plaas Grassmere No. 8729	5, 0345 ha	4 993 m²	22951/2000	Geen	Onbepaald (Buite Skema)	Geen
2.	Gedeelte 2 van die Plaas Bushyvales No. 8619	6, 3849 ha	5 124 m²	10923/2002	Geen	Onbepaald (Buite Skema)	Geen
3.	Gedeelte15 van die Plaas Grassmere No. 8729	9, 1718 ha	1 642 m²	22951/2000	Geen	Onbepaald (Buite Skema)	Geen
4.	Gedeelte 3 van die Plaas Bushyvales No. 15277	44, 0003 ha	7 547 m²	14065/1995	Geen	Onbepaald (Buite Skema)	Geen
5.	Gedeelte 5 van die Plaas Bushyvales No. 15277	63, 7648 ha	3 294 m²	14063/1995	Geen	Onbepaald (Buite Skema)	Geen
6.	Restant van Gedeelte 2 van die Plaas Southbroom No. 13471	64, 4198 ha	8 900 m²	36106/2001	Geen	Onbepaald (Buite Skema)	Geen
7.	Restant van die Plaas Bushyvales No. 15277	175,3994 ha	2, 2190 ha	14066/1995	Geen	Onbepaald (Buite Skema)	Geen
8.	Restant van die Plaas Peckham No. 15278	98, 4076 ha	2 085 m <sup>2</sup>	36106/2001	Geen	Onbepaald (Buite Skema)	Geen
9.	Gedeelte 4 van die Plaas Bushyvales No. 15277	142, 3770 ha	8, 7684 ha	36106/2001	Geen	Onbepaald (Buite Skema)	Geen

### BYLAE

EN NEEM VERDER KENNIS dat indien u van voorneme is om vergoeding te eis as gevolg van die onteiening, u uitgenooi word om in hierdie verband met die LUR in onderhandeling te tree;

EN NEEM VERDER KENNIS dat u aandag gevestig word op die bepalings van artikel 9(5)(a) wat bepaal dat -

"'n Onteiening vermeld in subartikel (4) is onmiddellik van krag by publikasie van die kennisgewing in die Koerant al is vergoeding verskuldig met betrekking tot sodanige eiendom nie finaal bepaal of betaal nie.".

'n Onteieningsplan wat die geraamde omvang van die onteiening op die geraakte eiendom beskryf is tydens kantoorure by die onderstaande adres beskikbaar vir inspeksie en 'n afskrif sal op versoek beskikbaar gemaak word.

Kontakbesonderhede:

Hoof: Vervoer Privaatsak X9043 PIETERMARITZBURG 3200

MNR R PILLAY, LPW 14/01/17

Telefoniese Navrae: Telno.: Faksno.: Mnr. L Dikwayo (033) 355 0087 (033) 345 8673

Lid van die Uitvoerende Raad van die Provinsie van KwaZulu-Natal verantwoordelik vir Menslike Nedersettings en Openbare Werke

### ISAZISO NGOKWESIGABA 9(4)(a) SOMTHETHO WOKUPHATHWA KOMHLABA NEMPAHLA ENGENAKUSUSWA WAKWAZULU-NATALI, 2014 (UMTHETHO NO. 2 KA 2014)

UYAZISWA ukuthi iLungu loMkhandlu oPhethe elibhekele ezokuHlaliswa kwaBantu nemiSebenzi yoMphakathi KwaZulu-Natali (ngemuva kwalokhu elizobizwa "ngeLungu loMkhandlu oPhethe"), ngalokhu likhipha isaziso ngokwesigaba 9(4)(a) soMthetho wokuPhathwa koMhlaba neMpahla eNgenakususwa waKwaZulu-Natali, 2014 (uMthetho No. 2 ka 2014) (ngemuva kwalokhu ozobizwa "ngoMthetho"), ngenhloso yalo yokudla lo mhlaba ochazwe ngezansi, njengoba kuhlongozwe ngokwezinhlinzeko zesigaba 8 soMthetho;

No.	Ukuchazwa koMhlaba	Ububanzi boMhlaba	Ubungako bomhlaba ozodliwa	ltayitela lokuDluliswa	Unala malungelo	Uklanyelwe lokhu	lmisebenzi eqhutshwa kuwona
1.	iNgxenye 24 yePulazi i- Grassmere No. 8729	5, 0345 wamahektha	4 993 m²	22951/2000	Awekho	Akunqunyiwe (akukho ohlelweni)	Ayikho
2.	iNgxenye 2 yePulazi i- Bushyvales No. 8619	6, 3849 wamahektha	5 124 m²	10923/2002	Awekho	Akunqunyiwe (akukho ohlelweni)	Ayikho
3.	iNgxenye 15 yePulazi i- Grassmere No. 8729	9, 1718 wamahektha	1 642 m²	22951/2000	Awekho	Akunqunyiwe (akukho ohlelweni)	Ayikho
4.	iNgxenye 3 yePulazi i- Bushyvales No. 15277	44, 0003 wamahektha	7 547 m²	14065/1995	Awekho	Akunqunyiwe (akukho ohlelweni)	Ayikho
5.	iNgxenye 5 yePulazi i- Bushyvales No, 15277	63, 7648 wamahektha	3 294 m²	14063/1995	Awekho	Akunqunyiwe	Ayikho
6.	iNsalela yeNgxenye 2 yePulazi i- Southbroom No. 13471	64, 4198 wamahektha	8 900 m²	36106/2001	Awekho	Akunqunyiwe (akukho ohlelweni)	Ayikho
7.	iNsalela yePulazi i- Bushyvales No. 15277	175, 3994 wamahektha	2, 2190 wamahektha	14066/1995	Awekho	Akunqunyiwe (akukho ohlelweni)	Ayikho
8.	iNsalela yePulazi i- Peckham No. 15278	98, 4076 wamahektha	2 085 m²	36106/2001	Awekho	Akunqunyiwe (akukho ohlelweni)	Ayikho
9.	iNgxenye 4 yePulazi i- Bushyvales No. 15277	142, 3770 wamahektha	8, 7684 wamahektha	36106/2001	Awekho	Akunqunyiwe (akukho ohlelweni)	Ayikho

FUTHI UYAZISWA ukuthi uma uhlose ukufuna inkokhelo ngenxa yokudliwa komhlaba uyamenywa ukuba uxoxisane neLungu loMkhandlu oPhethe mayelana nalokhu;

FUTHI UYANXUSWA ukuthi ubheke izinhlinzeko zesigaba 9(5)(a) ezihlinzeka ngokuthi:

"Noma yikuphi ukudliwa komhlaba okukhulunywe ngakho kwisigatshana (4) kuyokwenzeka ngokushesha ngemuva kokushicilelwa kwesaziso nakuba inkokhelo eyokhishwa mayelana nalowo mhlaba ingakanqunywa noma ingakakhokhwa".

Ipulani yoMhlaba ozoDliwa ekhombisa ubungako bomhlaba ozodliwa emhlabeni othintekayo iyatholakala ukuze ihlolwe ngesikhathi somsebenzi ekhelini elihlinzekwe ngezansi futhi ikhophi iyatholakala uma kwenziwe isicelo.

### Imininingwane yokuxhumana:

INhloko yoMnyango wezokuThutha Private Bag X9043 PIETERMARITZBURG

Imibuzo ngocingo: Ucingo: Ifeksi:

Mnuz. L Dikwayo (033) 355 0087 (033) 345 8673

MNU. R PILLAY 14/07/17

iLungu loMkhandlu oPhethe esiFundazweni saKwaZulu-Natali elibhekele ezokuHlaliswa kwaBantu nemiSebenzi yoMphakathi

2		<b>transport</b> Department: Transport Province of KwaZulu-Natal		GAZETTE LGKZNG14-2017-JUL REGION: ALL
1)	Application N	Number: APP0085614	2)	Gazette Number: LGKZNG14-2017-JUL
3)	CC) ID NO. 20030	MTENTWENI MOTOR BUS (OPERATING 1600323 NOT AVAILABLE	4)	Applicant Address: PO BOX 10006 PORT SHEPSTONE 4240
5)	Existing Lice ID NO. NOT A	nce Holder: NOT APPLICABLE APPLICABLE	6)	Existing Licence Holder Address: NOT APPLICABLE
7)	Type of appli	cation: NEW OPERATING LICENCE	8)	Operating Licence Number: NOTAVAILABLE
9)	Vehicle Type	: BUS	10)	1 X 66 (SEATED) + 0 (STANDING)
11)	Region: UGU	I-OGWINI		
12.1	THE PRO			E TO PRE-ARRANGED PICK UP POINT WITHIN OINT TO POINTS WITHIN THE REPUBLIC OF

		<b>transport</b> Department: Transport Province of KwaZulu-Natal		GAZETTE LGKZNG14-2017-JUL REGION: ALL	
1)	Application N	Number: APP0085921	2)	Gazette Number: LGKZNG14-2017-JUL	
3)	Applicant: O ID NO. 83011 Association:		4)	Applicant Address: 236 KHAN ROAD RAISETHORPE 3201	
5)	Existing Lice ID NO. 40111	ence Holder: RS CHEDIE 05114089	6)	Existing Licence Holder Address: 35 GOGAS RD RAISETHORPE, PMBURG KWAZULU-NATAL KWA-ZULU NATAL 3201	
7)	<b>Type of appl</b> i TRANSFER	ication: RENEWAL AND DECEASED	8)	Operating Licence Number: LKNKZN0146419	
9)	Vehicle Type	: MINIBUS	10)	1 X 12 (SEATED) + 0 (STANDING)	
11)	Region: UMC	GUNGUNDLOVU			
12.1	ROUTE D	URBAN			
	INBOUND (FORWARD) FROM (ORIGIN): RETIEF STREET RANK NO.3-CHURCH STREET TO PIETERMARITZ (KPC0038) VIA: RETIEF, PRINCE, GEORGE, GARFIEL, CHURCH, RETIEF, PRINCE ALFRED, ECHO, OHRTMANN, N3 TO (DESTINATION): DURBAN OUTBOUND (RETURN) FROM (ORIGIN): DURBAN VIA: N3, CHURCH, RETIEF TO (DESTINATION): RETIRF STREET RANK NO.3-CHURCH TO PIETERMARITZ (KPX0038)				
12.2	2 ROUTE D	URBAN			
	FROM (OI VIA: RETI TO (DEST OUTBOUN FROM (OI	) (FORWARD) RIGIN): RETIEF STREET RANK NO.3-CH EF, PRINCE, GEORGE, GARFIEL, CHUF "INATION): DURBAN ND (RETURN) RIGIN): DURBAN CHURCH, RETIEF		REET TO PIETERMARITZ (KPC0038) EF, PRINCE ALFRED, ECHO, OHRTMANN, N3	

			<b>transport</b> Department: Transport Province of KwaZulu-Natal			GAZETTE LGKZNG14-2017-JUL REGION: ALL
1)	Ар	plication N	lumber: APP0089813		2)	Gazette Number: LGKZNG14-2017-JUL
3)	ю	<b>NO</b> . 28080	F MAKUBU 25113089 INTUTHUKO TAXI ASSOCIATIO	N	4)	Applicant Address: P . O. BOX 303 DANNHAUSER KWAZULU-NATAL 3080
5)			nce Holder: NOT APPLICABLE		6)	Existing Licence Holder Address: NOT APPLICABLE
7)	Ту	pe of appli	cation: NEW OPERATING LICE	INCE	8)	Operating Licence Number: NOTAVAILABLE
9)	Ve	hicle Type	: MINIBUS		10)	1 X 15 (SEATED) + 0 (STANDING)
11)	Re	gion: AMA	JUBA			
12.1		FROM DA	USER TO DUNDEE: NNHAUSER TAXI RANK PASS S OAD TO DUNDEE TAXI RANK .			D PASS HATTINGSPRUIT ENTER DUNDEE ON
12.2			NNHAUSER TAXI PROCEED EN T, PROCEED ENTER ON ALLE			RIGHT PASS BALLENGEICH PASS KILBARCHEN XI RANK AND RETURN.
12.3						REET TO N11 TURN LEFT PASS SUNSET AD TUIRN LEFT TO TAXI RANK AND RETURN.
12.4			ANYADU TAXI RANK TO DUND O TAXI RANK.	EE PASS SH	IONGV	WE NEW MINE ENTERS DUNDEE WILSONS
12.5	5 FROM DANNHAUSER RANK, PROCEED TO N11 TURN LEFT PASS SUNSET HOTEL PASS BLATBACK LUFORE ENTER LADYSMITH TURN LEFT PROCEED TO PIETERS ENTER N11, TURN LEFT PASS COLENSO PASS ESTCOURT ON ULTRA CITY PASS MOOIRIVER PASS TOLLGATE PASS PIETERMARITZBURG, PINETOWN ENTER DURBAN ON BEREA ROADTURN LEFT ON ALBERT STREET TO WORBAN STATION TAXI RANK AND RETURN.					
12.6			ISER TO VRYHEID FROM DANI TAXI RANK AND RETURN.	NHAUSER PA	ASSES	S DUNDEE, PASS TAY SIDE, STRAIGHT TO
12.7		FROM MB	E TO DANNHAUSER ABANE TAXI RANK TO DANNH T PASS ANNIEVILLE T-JUNCTI			EELDRIFT TURN LEFT PASS HILLTOP FARM MBABANE.
12.8			ANYADU, TURN LEFT PROCEE JSER, TURN LEFT TO THE RAN			P, TURN RIGHT ENTER MAIN ROAD TO SAME ROUTE.

	<b>transport</b> Department:         Transport         Province of KwaZulu-Natal		GAZETTE LGKZNG14-2017-X REGION: ALL	
1)	Application Number: APP0089818	2)	Gazette Number: LGKZNG14-2017-JUL	
3)	Applicant: HR MTHEMBU ID NO. 6102205507088 Association: NGWELEZANE TAXI ASSOCIATION	4)	Applicant Address: PO BOX 78372 EMPANGENI	
5)	Existing Licence Holder: NOT APPLICABLE ID NO. NOT APPLICABLE	6)	3880 <b>Existing Licence Holder Address:</b> NOT APPLICABLE	
7)	Type of application: NEW OPERATING LICENCE	8)	Operating Licence Number: NOTAVAIL/	ABLE
9)	Vehicle Type: MINIBUS	10)	1 X 13 (SEATED) + 0 (STANDING)	
11)	Region: UTHUNGULU			
12.1	FROM NGWELEZANE INTO NGWELEZANE INTO TH LEFT INTO D1557 AND RETURN (IF MANGOSUTHU			Y TURN
12.2	D1557 AND RETURN OR PROCEED TO NGWELEZAI	NE HO	SPITAL.	
12.3	FROM NGWELEZANE INTO AMANGWE HIGHWAY P MADLEBE ROAD AND RETURN.	ROCE	ED TO D880 AND RETURN OR TURN LEF	T INTO
12.4	FROM NGWELEZANE INTO NGWELEZANE ROAD TURN LEFT INTO TANNER ROAD AND TURN RIGHT INTO RANK B AND RETURN OR PROCEED TO TANNER ROAD AND TURN RIGHT THEN TURN LEFT INTO MAIN ROAD(ESHOWE ROAD) AND LEFT INTO FRANK BULL AND RIGHT INTO OLD MAIN ROAD, TURN RIGHT OXLAND ROAD TO MAXWELL ROAD AND TURN LEFT INTO LOT 63 OR PROCEED TO COMMERCIAL ROAD AND TURN RIGHT THEN LEFT INTO UNION STREET TO NPA (WAR MEMMORIAL HOSPITAL) AND LEFT INTO UKHULA STREET TURN RIGHT INTO BIYELA STREET AND LEFT INTO MAXWELL STREET AND TURN LEFT INTO SMITH STREET AND RIGHT TO COMMERCIAL ROAD OR TURN LEFT FROM NGWELEZANE INTO WESTERN BYPASS MR 166 (MELMOTH ROAD) AND PROCEED TO UKHULA STREET OR TURN RIGHT INTO MAIN ROAD R34 (ESHOWE ROAD) AND TURN LEFT INTO MAXWELL STREET AND RETURN OR FROM NGWELEZANE ROAD TURN LEFT INTO DUNFORD ROAD AND TURN LEFT INTO GEMIN ROAD AND LEFT INTO SIGMA CRESCENT PROCEED TO GEMIN ROAD TURN LEFT TO DUNFORD ROAD AND TURN RIGHT INTO PRESIDENT SWART AND LEFT INTO MAIN ROAD OR TURN LEFT INTO PRESIDENT SWART TURN RIGHT INTO DUNN ROAD AND LEFT OR RIGHT TO FRANK BULL.			
12.5	FROM NGWELEZANE INTO NGWELEZANE ROAD TU UNIVERSITY PARK AND RETURN.	JRN R	RIGHT INTO (OLD N3) R102 TURN RIGHT II	ΝΤΟ
12.6	NGWELEZANE TO RICHARDSBAY FROM NGWELEZANE INTO NGWELEZANE ROAD LEFT INTO TANNER AND RIGHT INTO MAIN ROAD R34 (JOHN ROSS HIGHWAY) TURN LEFT INTO GELEIRGANG AND TURN INTO ALLUMINA ALLE TO CHACKLINE TURN RIGHT INTO GUIDEN GRACHT TURN LEFT INTO BULLION BOULAVARD TURN LEFT OR RIGHT INTO CBD AND RETURN PROCEED TO JOHN ROSS HIGHWAY BY KRUGER RAND AND TURN RIGHT INTO R34 (MTUBA ROAD) TURN RIGHT ALKAN STRAND (BEACHES) AND RETURN.			
12.7	FROM NGWELEZANE TAXI RANK TO POINT WITHIN SETTING DOWN OF PASSENGERS EN ROUTE.	THE F	PROVINCE OF KZN ONLY. NO PICKING U	POR
12.8	NGWELEZANE TO EMPANGENI AND EMPANGENI R	AIL.		
	FROM APPROVED TAXI RANK IN NGWELEZANE BY INTO INKANYAMBA DRIVE AT UMHLATHUZE VILLAO AND DROP LEFT INTO INKANYAMBA DRIVE TURN F DROP TURN RIGHT INTO R34 ESHOWE ROAD TURI RIGHT INTO R34 ESHOWE ROAD TURN LEFT INTO INTO APOLO AVE PICK AND DROP TO PRESIDENT	ge pic Right N Left Weigh	CK AND DROP LEFT INTO INQE AVENUE F INTO MR166 WESTERN BYPASS PICK AN T INTO MAXWELL STREET DROP OFF TU HTMAN AVENUE PICK AND DROP TURN I	PICK ND RN
12.9	ALTERNATIVE.			
	FROM NGWELEZANE ROAD LEFT INTO INKANYAM AT UMHLATHUZE VILLAGE PICK AND DROP TURN I TURN LEFT INTO NGWELEZANE ROAD PICK AND D INTO APPROVED TAXI RANK AND RETURN.	RIGHT	INTO INKANYAMBA DRIVE PICK AND DR	RIVE

	transport         Department:         Transport         Province of KwaZulu-Natal	GAZETTE LGKZNG14-2017-JUL REGION: ALL
12.10	ALTERNATIVE	
	FROM NGWELEZANE ROAD TURN LEFT INTO DUNNFORD ROAD P PRESIDENT SWART PICK UP AND DROP TURN RIGHT INTO WEIGH OXLAND STRAIGHT TO MAXWELL STREET PICK AND DROP TURN RETURN.	ITMAN AVENUE TURN RIGHT INTO
12.11	ALTERNATIVE. FROM DUNNFORD ROAD TURN RIGHT INTO PRESIDENT SWART F PAUL AVENUE PICK AND DROP TURN LEFT INTO HOSPITAL ROAD UNION STREET PICK AND DROP TURN RIGHT INTO COMMERCIAL INTO MAXWELL STREET TURN RIGHT INTO LOT 63 DROP OFF AND	PICK AND DROP TURN LEFT INTO ROAD PICK AND DROP TURN LEFT
12.12	NGWELEZANE TO ISIGISI.	
	FROM APPROVED TAXI RANK IN NGWELEZANE LEFT INTO EMANG MAKHOSONKE ROAD PICK AND DROP TURN RIGHT INKANYEZI RO MADLEBE ROAD PICK AND DROP TO ISIGISI AND RETURN.	

			<b>transport</b> Department: Transport Province of KwaZulu-Natal			GAZETTE LGKZNG14-2017-JUL REGION: ALL
1)	Ар	plication I	Number: APP0089881	2)	Gazette Number: LG	KZNG14-2017-JUL
3)	ID	NO. 67031	N BUTHELEZI 20293082 NGWELEZANE TAXI ASSOCIATION	4)	Applicant Address: P O BOX 64 EMPANGENI 3880	
5)			ence Holder: NOT APPLICABLE APPLICABLE	6)	Existing Licence Hol NOT APPLICABLE	der Address:
7)	Туј	pe of appl	ication: NEW OPERATING LICENCE	8)	Operating Licence N	umber: NOTAVAILABLE
9)	Ve	hicle Type	: MINIBUS	10)	1 X 14 (SEATED) + 0	(STANDING)
11)	Re	gion: UTH	UNGULU			
12.1		LEFT INT	GWELEZANE INTO NGWELEZANE INTO THA O D1557 AND RETURN (IF MANGOSUTHU H	IIGHW	AY TURN RIGHT).	
12.2			WELEZANE INTO NGWELEZANE ROAD TU ID RETURN OR PROCEED TO NGWELEZAN			102 TURN RIGHT INTO
12.3			GWELEZANE INTO AMANGWE HIGHWAY PR E ROAD AND RETURN.	OCEE	D TO D880 AND RETU	JRN OR TURN LEFT INTO
12.4	FROM NGWELEZANE INTO NGWELEZANE ROAD TURN LEFT INTO TANNER ROAD AND TURN RIGHT INTO RANK B AND RETURN OR PROCEED TO TANNER ROAD AND TURN RIGHT THEN TURN LEFT INTO MAIN ROAD(ESHOWE ROAD) AND LEFT INTO FRANK BULL AND RIGHT INTO OLD MAIN ROAD, TURN RIGHT OXLAND ROAD TO MAXWELL ROAD AND TURN LEFT INTO LOT 63 OR PROCEED TO COMMERCIAL ROAD AND TURN RIGHT THEN LEFT INTO UNION STREET TO NPA (WAR MEMMORIAL HOSPITAL) AND LEFT INTO UKHULA STREET TURN RIGHT INTO BIYELA STREET AND LEFT INTO MAXWELL STREET AND TURN LEFT INTO SMITH STREET AND RIGHT TO COMMERCIAL ROAD OR TURN LEFT FROM NGWELEZANE INTO WESTERN BYPASS MR 166 (MELMOTH ROAD) AND PROCEED TO UKHULA STREET OR TURN RIGHT INTO MAIN ROAD R34 (ESHOWE ROAD) AND TURN LEFT INTO MAXWELL STREET AND RETURN OR FROM NGWELEZANE ROAD TURN LEFT INTO DUNFORD ROAD AND TURN LEFT INTO GEMIN ROAD AND LEFT INTO SIGMA CRESCENT PROCEED TO GEMIN ROAD TURN LEFT TO DUNFORD ROAD AND TURN RIGHT INTO PRESIDENT SWART AND LEFT INTO MAIN ROAD OR TURN LEFT INTO PRESIDENT SWART TURN RIGHT INTO DUNN ROAD AND LEFT OR RIGHT TO					THEN TURN LEFT INTO D MAIN ROAD, TURN ROCEED TO PA (WAR MEMMORIAL TAND LEFT INTO MERCIAL ROAD OR TURN AND PROCEED TO TURN LEFT INTO NTO DUNFORD ROAD ED TO GEMIN ROAD ND LEFT INTO MAIN
12.5			WELEZANE INTO NGWELEZANE ROAD TU ITY PARK AND RETURN.	RN RI	GHT INTO (OLD N3) R	102 TURN RIGHT INTO
12.6		NGWELEZANE TO RICHARDSBAY FROM NGWELEZANE INTO NGWELEZANE ROAD LEFT INTO TANNER AND RIGHT INTO MAIN ROAD R34 (JOHN ROSS HIGHWAY) TURN LEFT INTO GELEIRGANG AND TURN INTO ALLUMINA ALLE TO CHACKLINE TURN RIGHT INTO GUIDEN GRACHT TURN LEFT INTO BULLION BOULAVARD TURN LEFT OR RIGHT INTO CBD AND RETURN PROCEED TO JOHN ROSS HIGHWAY BY KRUGER RAND AND TURN RIGHT INTO R34 (MTUBA ROAD) TURN RIGHT ALKAN STRAND (BEACHES) AND RETURN.				
12.7			GWELEZANE TAXI RANK TO POINT WITHIN DOWN OF PASSENGERS EN ROUTE.	THE P	ROVINCE OF KZN ON	ILY. NO PICKING UP OR
12.8		NGWELE	ZANE TO EMPANGENI AND EMPANGENI RA	AIL.		
		FROM APPROVED TAXI RANK IN NGWELEZANE BY NGWELEZANE ROAD PICK UP AND DROP OF LEFT INTO INKANYAMBA DRIVE AT UMHLATHUZE VILLAGE PICK AND DROP LEFT INTO INQE AVENUE PICK AND DROP LEFT INTO INKANYAMBA DRIVE TURN RIGHT INTO MR166 WESTERN BYPASS PICK AND DROP TURN RIGHT INTO R34 ESHOWE ROAD TURN LEFT INTO MAXWELL STREET DROP OFF TURN RIGHT INTO R34 ESHOWE ROAD TURN LEFT INTO WEIGHTMAN AVENUE PICK AND DROP TURN LEFT INTO APOLO AVE PICK AND DROP TO PRESIDENT SWART AND RETURN.				
12.9		INTO APOLO AVE PICK AND DROP TO PRESIDENT SWART AND RETURN. ALTERNATIVE. FROM NGWELEZANE ROAD LEFT INTO INKANYAMBA DRIVE PICK AND DROP LEFT INTO INQE AVENUE AT UMHLATHUZE VILLAGE PICK AND DROP TURN RIGHT INTO INKANYAMBA DRIVE PICK AND DRIVE TURN LEFT INTO NGWELEZANE ROAD PICK AND DROP TURN LEFT INTO TANNER ROAD TURN RIGHT INTO APPROVED TAXI RANK AND RETURN.				

		<b>transport</b> Department: Transport Province of KwaZulu-Natal	GAZETTE LGKZNG14-2017-JUL REGION: ALL
12.10	ALTERN	ATIVE	
	PRESIDE	STRAIGHT TO MAXWELL STREET PICK AND D	RD ROAD PICK AND DROP TURN LEFT INTO NTO WEIGHTMAN AVENUE TURN RIGHT INTO PROP TURN LEFT INTO LOT 63 DROP OFF AND
12.11	PAUL AV UNION S	UNNFORD ROAD TURN RIGHT INTO PRESIDE ENUE PICK AND DROP TURN LEFT INTO HOSI	PITAL ROAD PICK AND DROP TURN LEFT INTO MMERCIAL ROAD PICK AND DROP TURN LEFT
12.12	NGWELE	ZANE TO ISIGISI.	
	MAKHOS	PPROVED TAXI RANK IN NGWELEZANE LEFT I SONKE ROAD PICK AND DROP TURN RIGHT IN E ROAD PICK AND DROP TO ISIGISI AND RETU	KANYEZI ROAD PICK AND DROP TURN LEFT INTO

		Department: Transport Province of KwaZulu-Natal		<b>GAZETTE</b> LGKZNG14-2017-JUL REGION: ALL		
1)	Application	n Number: APP0089883	2)	Gazette Number: LGKZNG14-2017-JUL		
3)	ID NO. 65	: TZ MSOMI )5235482082 on: NGWELEZANE TAXI ASSOCIATION	4)	Applicant Address: PO BOX 8364 EMPANGENI 3910		
5)		icence Holder: NOT APPLICABLE T APPLICABLE	6)	Existing Licence Holder Address: NOT APPLICABLE		
7)	Type of a	oplication: NEW OPERATING LICENCE	8)	<b>Operating Licence Number:</b> NOTAVAILABLE		
9)	Vehicle T	vpe: MINIBUS	10)	1 X 15 (SEATED) + 0 (STANDING)		
11)	Region: L	THUNGULU				
12.1		NGWELEZANE INTO NGWELEZANE INTO THA NTO D1557 AND RETURN (IF MANGOSUTHU H		YISE DRIVE OR MANGOSUTHU HIGHWAY TURN WAY TURN RIGHT).		
12.2	D1557	AND RETURN OR PROCEED TO NGWELEZAN	NE HO			
12.3	MADL	BE ROAD AND RETURN.		ED TO D880 AND RETURN OR TURN LEFT INTO		
	MAIN RIGHT COMM HOSP MAXW LEFT I UKHU MAXW AND T TURN ROAD FRANI	FROM NGWELEZANE INTO NGWELEZANE ROAD TURN LEFT INTO TANNER ROAD AND TURN RIGHT INTO RANK B AND RETURN OR PROCEED TO TANNER ROAD AND TURN RIGHT THEN TURN LEFT INTO MAIN ROAD(ESHOWE ROAD) AND LEFT INTO FRANK BULL AND RIGHT INTO OLD MAIN ROAD, TURN RIGHT OXLAND ROAD TO MAXWELL ROAD AND TURN LEFT INTO LOT 63 OR PROCEED TO COMMERCIAL ROAD AND TURN RIGHT THEN LEFT INTO UNION STREET TO NPA (WAR MEMMORIAL HOSPITAL) AND LEFT INTO UKHULA STREET TURN RIGHT INTO BIYELA STREET AND LEFT INTO MAXWELL STREET AND TURN LEFT INTO SMITH STREET AND RIGHT TO COMMERCIAL ROAD OR TURN LEFT FROM NGWELEZANE INTO WESTERN BYPASS MR 166 (MELMOTH ROAD) AND PROCEED TO UKHULA STREET OR TURN RIGHT INTO MAIN ROAD R34 (ESHOWE ROAD) AND TURN LEFT INTO MAXWELL STREET AND RETURN OR FROM NGWELEZANE ROAD TURN LEFT INTO DUNFORD ROAD AND TURN LEFT INTO GEMIN ROAD AND LEFT INTO SIGMA CRESCENT PROCEED TO GEMIN ROAD TURN LEFT TO DUNFORD ROAD AND TURN RIGHT INTO PRESIDENT SWART AND LEFT INTO MAIN ROAD OR TURN LEFT INTO PRESIDENT SWART TURN RIGHT INTO DUNN ROAD AND LEFT OR RIGHT TO				
12.5		NGWELEZANE INTO NGWELEZANE ROAD TU RSITY PARK AND RETURN.	JRN RI	RIGHT INTO (OLD N3) R102 TURN RIGHT INTO		
12.6	FROM (JOHN CHAC OR RIG RIGHT	NGWELEZANE TO RICHARDSBAY FROM NGWELEZANE INTO NGWELEZANE ROAD LEFT INTO TANNER AND RIGHT INTO MAIN ROAD R34 (JOHN ROSS HIGHWAY) TURN LEFT INTO GELEIRGANG AND TURN INTO ALLUMINA ALLE TO CHACKLINE TURN RIGHT INTO GUIDEN GRACHT TURN LEFT INTO BULLION BOULAVARD TURN LEFT OR RIGHT INTO CBD AND RETURN PROCEED TO JOHN ROSS HIGHWAY BY KRUGER RAND AND TURN RIGHT INTO R34 (MTUBA ROAD) TURN RIGHT ALKAN STRAND (BEACHES) AND RETURN.				
12.7	SETTI	NGWELEZANE TAXI RANK TO POINT WITHIN NG DOWN OF PASSENGERS EN ROUTE. LEZANE TO EMPANGENI AND EMPANGENI R.		PROVINCE OF KZN ONLY. NO PICKING UP OR		
12.9	FROM INTO I AND C DROP RIGHT INTO A ALTEF FROM AT UM TURN	APPROVED TAXI RANK IN NGWELEZANE BY NKANYAMBA DRIVE AT UMHLATHUZE VILLAG ROP LEFT INTO INKANYAMBA DRIVE TURN R TURN RIGHT INTO R34 ESHOWE ROAD TURN INTO R34 ESHOWE ROAD TURN LEFT INTO N POLO AVE PICK AND DROP TO PRESIDENT S NATIVE. NGWELEZANE ROAD LEFT INTO INKANYAMI HLATHUZE VILLAGE PICK AND DROP TURN F	NGWE BE PIC RIGHT N LEFT WEIGH SWAR BA DR RIGHT	T INTO MAXWELL STREET DROP OFF TURN HTMAN AVENUE PICK AND DROP TURN LEFT		
L						

	<b>transport</b> Department:         Transport         Province of KwaZulu-Natal	GAZETTE LGKZNG14-2017-JUL REGION: ALL
12.10	ALTERNATIVE	
	FROM NGWELEZANE ROAD TURN LEFT INTO DUNNFORD PRESIDENT SWART PICK UP AND DROP TURN RIGHT INT OXLAND STRAIGHT TO MAXWELL STREET PICK AND DRO RETURN.	O WEIGHTMAN AVENUE TURN RIGHT INTO
12.11	ALTERNATIVE. FROM DUNNFORD ROAD TURN RIGHT INTO PRESIDENT PAUL AVENUE PICK AND DROP TURN LEFT INTO HOSPIT, UNION STREET PICK AND DROP TURN RIGHT INTO COMM INTO MAXWELL STREET TURN RIGHT INTO LOT 63 DROP	AL ROAD PICK AND DROP TURN LEFT INTO IERCIAL ROAD PICK AND DROP TURN LEFT
12.12	NGWELEZANE TO ISIGISI.	
	FROM APPROVED TAXI RANK IN NGWELEZANE LEFT INTO MAKHOSONKE ROAD PICK AND DROP TURN RIGHT INKAI MADLEBE ROAD PICK AND DROP TO ISIGISI AND RETURN	NYEZI ROAD PICK AND DROP TURN LEFT INTO

	<b>transport</b> Department:         Transport         Province of KwaZulu-Natal		<b>GAZETTE</b> LGKZNG14-2017-JUL REGION: ALL	
1)	Application Number: APP0089887	2)	Gazette Number: LGKZNG14-2017-JUL	
3)	Applicant: MB SHONGWE ID NO. 7403205429086 Association: NGWELEZANE TAXI ASSOCIATION	4)	Applicant Address: P O BOX 78275 EMPANGENI	
5)	Existing Licence Holder: NOT APPLICABLE ID NO. NOT APPLICABLE	6)	3880 <b>Existing Licence Holder Address:</b> NOT APPLICABLE	
7)	Type of application: NEW OPERATING LICENCE	8)	<b>Operating Licence Number:</b> NOTAVAILABLE	
9)	Vehicle Type: MINIBUS	10)	1 X 14 (SEATED) + 0 (STANDING)	
11)	Region: UTHUNGULU			
12.1	LEFT INTO D1557 AND RETURN (IF MANGOSUTHU			
12.2	D1557 AND RETURN OR PROCEED TO NGWELEZA	NE HO	DSPITAL.	
12.3	FROM NGWELEZANE INTO AMANGWE HIGHWAY P MADLEBE ROAD AND RETURN.	ROCE	ED TO D880 AND RETURN OR TURN LEFT INTO	
12.4	FROM NGWELEZANE INTO NGWELEZANE ROAD TURN LEFT INTO TANNER ROAD AND TURN RIGHT INTO RANK B AND RETURN OR PROCEED TO TANNER ROAD AND TURN RIGHT THEN TURN LEFT INTO MAIN ROAD(ESHOWE ROAD) AND LEFT INTO FRANK BULL AND RIGHT INTO OLD MAIN ROAD, TURN RIGHT OXLAND ROAD TO MAXWELL ROAD AND TURN LEFT INTO LOT 63 OR PROCEED TO COMMERCIAL ROAD AND TURN RIGHT THEN LEFT INTO UNION STREET TO NPA (WAR MEMMORIAL HOSPITAL) AND LEFT INTO UKHULA STREET TURN RIGHT INTO BIYELA STREET AND LEFT INTO MAXWELL STREET AND TURN LEFT INTO SMITH STREET AND RIGHT TO COMMERCIAL ROAD OR TURN LEFT FROM NGWELEZANE INTO WESTERN BYPASS MR 166 (MELMOTH ROAD) AND PROCEED TO UKHULA STREET AND RETURN OR FROM NGWELEZANE ROAD TURN LEFT INTO MAXWELL STREET AND RETURN OR FROM NGWELEZANE ROAD TURN LEFT INTO DUNFORD ROAD AND TURN LEFT INTO GEMIN ROAD AND LEFT INTO SIGMA CRESCENT PROCEED TO GEMIN ROAD TURN LEFT TO DUNFORD ROAD AND TURN RIGHT INTO PRESIDENT SWART AND LEFT INTO MAIN ROAD OR TURN LEFT INTO PRESIDENT SWART TURN RIGHT INTO DUNN ROAD AND LEFT OR RIGHT TO FRANK BULL.			
12.5	FROM NGWELEZANE INTO NGWELEZANE ROAD TO UNIVERSITY PARK AND RETURN.	URN R	RIGHT INTO (OLD N3) R102 TURN RIGHT INTO	
12.6	NGWELEZANE TO RICHARDSBAY FROM NGWELEZANE INTO NGWELEZANE ROAD LI (JOHN ROSS HIGHWAY) TURN LEFT INTO GELEIRO CHACKLINE TURN RIGHT INTO GUIDEN GRACHT T OR RIGHT INTO CBD AND RETURN PROCEED TO J RIGHT INTO R34 (MTUBA ROAD) TURN RIGHT ALKA	GANG A URN L IOHN F	AND TURN INTO ALLUMINA ALLE TO LEFT INTO BULLION BOULAVARD TURN LEFT ROSS HIGHWAY BY KRUGER RAND AND TURN	
12.7	FROM NGWELEZANE TAXI RANK TO POINT WITHIN SETTING DOWN OF PASSENGERS EN ROUTE.	I THE F	PROVINCE OF KZN ONLY. NO PICKING UP OR	
12.8	NGWELEZANE TO EMPANGENI AND EMPANGENI F	RAIL.		
	FROM APPROVED TAXI RANK IN NGWELEZANE BY INTO INKANYAMBA DRIVE AT UMHLATHUZE VILLA AND DROP LEFT INTO INKANYAMBA DRIVE TURN I DROP TURN RIGHT INTO R34 ESHOWE ROAD TUR RIGHT INTO R34 ESHOWE ROAD TURN LEFT INTO INTO APOLO AVE PICK AND DROP TO PRESIDENT	ge pic Right N Lef <sup>-1</sup> Weigł	CK AND DROP LEFT INTO INQE AVENUE PICK INTO MR166 WESTERN BYPASS PICK AND T INTO MAXWELL STREET DROP OFF TURN HTMAN AVENUE PICK AND DROP TURN LEFT	
12.9	ALTERNATIVE.			
	FROM NGWELEZANE ROAD LEFT INTO INKANYAN AT UMHLATHUZE VILLAGE PICK AND DROP TURN TURN LEFT INTO NGWELEZANE ROAD PICK AND D INTO APPROVED TAXI RANK AND RETURN.	RIGHT	INTO INKANYAMBA DRIVE PICK AND DRIVE	

	transport         Department:         Transport         Province of KwaZulu-Natal	GAZETTE LGKZNG14-2017-JUL REGION: ALL
12.10	ALTERNATIVE	
	FROM NGWELEZANE ROAD TURN LEFT INTO DUNNFORD ROAD I PRESIDENT SWART PICK UP AND DROP TURN RIGHT INTO WEIG OXLAND STRAIGHT TO MAXWELL STREET PICK AND DROP TURN RETURN.	HTMAN AVENUE TURN RIGHT INTO
12.11	ALTERNATIVE. FROM DUNNFORD ROAD TURN RIGHT INTO PRESIDENT SWART PAUL AVENUE PICK AND DROP TURN LEFT INTO HOSPITAL ROAI UNION STREET PICK AND DROP TURN RIGHT INTO COMMERCIAI INTO MAXWELL STREET TURN RIGHT INTO LOT 63 DROP OFF AN	D PICK AND DROP TURN LEFT INTO ROAD PICK AND DROP TURN LEFT
12.12	NGWELEZANE TO ISIGISI.	
	FROM APPROVED TAXI RANK IN NGWELEZANE LEFT INTO EMAN MAKHOSONKE ROAD PICK AND DROP TURN RIGHT INKANYEZI R MADLEBE ROAD PICK AND DROP TO ISIGISI AND RETURN.	

		<b>transport</b> Department: Transport Province of KwaZulu-Natal			GAZETTE LGKZNG14-2017-JUL REGION: ALL
1)	Application N	Number: APP0089892	2)	Gazette Number: LG	KZNG14-2017-JUL
·	Applicant: S2 ID NO. 68021 Association:		4)	Applicant Address: PO BOX 78800 EMPANGENI	
	Existing Lice ID NO. NOT A	ence Holder: NOT APPLICABLE APPLICABLE	6)	3880 <b>Existing Licence Ho</b> NOT APPLICABLE	lder Address:
7)	Type of appli	ication: NEW OPERATING LICENCE	8)	Operating Licence N	lumber: NOTAVAILABLE
9)	Vehicle Type	: MINIBUS	10)	1 X 13 (SEATED) + 0	(STANDING)
11)	Region: UTH	UNGULU	•	- · ·	
12.1		WELEZANE INTO NGWELEZANE INTO THA O D1557 AND RETURN (IF MANGOSUTHU H			OSUTHU HIGHWAY TURN
12.2	D1557 AN	WELEZANE INTO NGWELEZANE ROAD TU D RETURN OR PROCEED TO NGWELEZAN	IE HO	SPITAL.	
12.3	MADLEBE	WELEZANE INTO AMANGWE HIGHWAY PF E ROAD AND RETURN.	ROCEE	ED TO D880 AND RET	URN OR TURN LEFT INTO
12.4	FROM NGWELEZANE INTO NGWELEZANE ROAD TURN LEFT INTO TANNER ROAD AND TURN RIGHT INTO RANK B AND RETURN OR PROCEED TO TANNER ROAD AND TURN RIGHT THEN TURN LEFT INTO MAIN ROAD(ESHOWE ROAD) AND LEFT INTO FRANK BULL AND RIGHT INTO OLD MAIN ROAD, TURN RIGHT OXLAND ROAD TO MAXWELL ROAD AND TURN LEFT INTO LOT 63 OR PROCEED TO COMMERCIAL ROAD AND TURN RIGHT THEN LEFT INTO UNION STREET TO NPA (WAR MEMMORIAL HOSPITAL) AND LEFT INTO UKHULA STREET TURN RIGHT INTO BIYELA STREET AND LEFT INTO MAXWELL STREET AND TURN LEFT INTO SMITH STREET AND RIGHT TO COMMERCIAL ROAD OR TURN LEFT FROM NGWELEZANE INTO WESTERN BYPASS MR 166 (MELMOTH ROAD) AND PROCEED TO UKHULA STREET OR TURN RIGHT INTO MAIN ROAD R34 (ESHOWE ROAD) AND TURN LEFT INTO MAXWELL STREET AND RETURN OR FROM NGWELEZANE ROAD TURN LEFT INTO DUNFORD ROAD AND TURN LEFT INTO GEMIN ROAD AND LEFT INTO SIGMA CRESCENT PROCEED TO GEMIN ROAD TURN LEFT TO DUNFORD ROAD AND TURN RIGHT INTO PRESIDENT SWART AND LEFT INTO MAIN ROAD OR TURN LEFT INTO PRESIDENT SWART TURN RIGHT INTO DUNN ROAD AND LEFT OR RIGHT TO FRANK BULL.				T THEN TURN LEFT INTO LD MAIN ROAD, TURN ROCEED TO PA (WAR MEMMORIAL ET AND LEFT INTO MERCIAL ROAD OR TURN ) AND PROCEED TO O TURN LEFT INTO NTO DUNFORD ROAD EED TO GEMIN ROAD ND LEFT INTO MAIN
12.5		WELEZANE INTO NGWELEZANE ROAD TU ITY PARK AND RETURN.	RN RI	GHT INTO (OLD N3) R	102 TURN RIGHT INTO
12.6	FROM NG (JOHN RC CHACKLIN OR RIGHT RIGHT IN	NGWELEZANE TO RICHARDSBAY FROM NGWELEZANE INTO NGWELEZANE ROAD LEFT INTO TANNER AND RIGHT INTO MAIN ROAD R34 (JOHN ROSS HIGHWAY) TURN LEFT INTO GELEIRGANG AND TURN INTO ALLUMINA ALLE TO CHACKLINE TURN RIGHT INTO GUIDEN GRACHT TURN LEFT INTO BULLION BOULAVARD TURN LEFT OR RIGHT INTO CBD AND RETURN PROCEED TO JOHN ROSS HIGHWAY BY KRUGER RAND AND TURN RIGHT INTO R34 (MTUBA ROAD) TURN RIGHT ALKAN STRAND (BEACHES) AND RETURN.			
12.7	SETTING	WELEZANE TAXI RANK TO POINT WITHIN DOWN OF PASSENGERS EN ROUTE.		ROVINCE OF KZN ON	NLY. NO PICKING UP OR
12.8	FROM AP INTO INKA AND DRO DROP TU RIGHT IN INTO APC ALTERNA FROM NO	ZANE TO EMPANGENI AND EMPANGENI R/ PROVED TAXI RANK IN NGWELEZANE BY ANYAMBA DRIVE AT UMHLATHUZE VILLAG IP LEFT INTO INKANYAMBA DRIVE TURN R RN RIGHT INTO R34 ESHOWE ROAD TURN TO R34 ESHOWE ROAD TURN LEFT INTO V DLO AVE PICK AND DROP TO PRESIDENT S TIVE. GWELEZANE ROAD LEFT INTO INKANYAME ATHUZE VILLAGE PICK AND DROP TURN F	NGWE IGHT I LEFT VEIGH SWAR	K AND DROP LEFT IN INTO MR166 WESTER INTO MAXWELL STR ITMAN AVENUE PICK T AND RETURN. IVE PICK AND DROP I	TO INQE AVENUE PICK IN BYPASS PICK AND EET DROP OFF TURN AND DROP TURN LEFT
	TURN LEF	T INTO NGWELEZANE ROAD PICK AND DR ROVED TAXI RANK AND RETURN.	-	-	-

	transport         Department:         Transport         Province of KwaZulu-Natal	GAZETTE LGKZNG14-2017-JUL REGION: ALL
12.10	ALTERNATIVE	
	FROM NGWELEZANE ROAD TURN LEFT INTO DUNNFORD ROAD PICK AND DROP TURN LEFT INTO PRESIDENT SWART PICK UP AND DROP TURN RIGHT INTO WEIGHTMAN AVENUE TURN RIGHT INTO OXLAND STRAIGHT TO MAXWELL STREET PICK AND DROP TURN LEFT INTO LOT 63 DROP OFF AND RETURN.	
12.11	ALTERNATIVE. FROM DUNNFORD ROAD TURN RIGHT INTO PRESIDENT SWART PICK AND DROP TURN LEFT INTO PAUL AVENUE PICK AND DROP TURN LEFT INTO HOSPITAL ROAD PICK AND DROP TURN LEFT INTO UNION STREET PICK AND DROP TURN RIGHT INTO COMMERCIAL ROAD PICK AND DROP TURN LEFT INTO MAXWELL STREET TURN RIGHT INTO LOT 63 DROP OFF AND RETURN.	
12.12	NGWELEZANE TO ISIGISI.	
	FROM APPROVED TAXI RANK IN NGWELEZANE LEFT INTO EMAN MAKHOSONKE ROAD PICK AND DROP TURN RIGHT INKANYEZI R MADLEBE ROAD PICK AND DROP TO ISIGISI AND RETURN.	

		<b>transport</b> Department: Transport <b>Province of KwaZulu-Natal</b>		<b>GAZETTE</b> LGKZNG14-2017-JUL REGION: ALL
1)	Application I	Number: APP0090195	2)	Gazette Number: LGKZNG14-2017-JUL
3)	Applicant: K ID NO. 72062 Association:		4)	Applicant Address: P O BOX 1848 OSIZWENI KWAZULU-NATAL 2940
5)	Existing Lice ID NO. NOT /	ence Holder: NOT APPLICABLE APPLICABLE	6)	Existing Licence Holder Address: NOT APPLICABLE
7)	Type of appl	ication: NEW OPERATING LICENCE	8)	Operating Licence Number: NOTAVAILABLE
9)	Vehicle Type	: MINIBUS	10)	1 X 15 (SEATED) + 0 (STANDING)
11) 12.1	Region: AMA			TLESTARTING POINTS1. FROM SECTION C
	INTERSET TILL INTE SCHOOL TURNLEF LEFT TO STATION MAKHAS/ TO(R34)N TOTOP R DEALER, LEFT TO FROM MA LEFT TO STREET PROCEEI TURN RIC DRIVE AN STREET A VOORTRI TOOSIZW	CTIONTURN LEFT TO MSOMI, PROCEED A RESECTION AND TURN RIGHT FIVE STAR S ROAD, PROCEED TILLINTERSECTION AND T TO (R34) NEWCASTLE ROAD.(B) TURN F TOPRANK,PROCEED UNTIL VALLEY CAFE ROAD AND ON THE INTERSECTION TURN ANA INTERSECTION ANDTURN RIGHT,PRO IEWCASTLE ROAD.(C) PROCEED TO OSIZV ANK, PROCEED TILL VALLEY CAFE INTERS PHUMLA MQASHI GENERAL DEALER,MAK EMPOMPINIAREA AND TURN LEFT TO (R34 ATHUKUSA INTERSECTION WITH (R34) NEV N11 THEN TURNRIGHT TO LADYSMITH RO TURN RIGHT TO VOORTREKKER AND TO T D FROM MATHUKUSA INTERSECTION WITH GHT TO N11 (NATIONAL ROAD) ANDPROCE IDPROCEED TO THE THIRD INTERSECTIO AND TURN LEFT TO EITHERMURCHISON O EKKER ROADTO NEWCASTLE TERMINUS / /ENI.CONDITIONS: NO PICKING UP OR DR	ND TU SHOPF TURI RIGHT INTEF LEFT DCEED WENI SECTI HASA 4)NEW WCAS VAD, A TONEV H (R34 EED TI N AND R N AND R N AND R N AND R	TO LONG HOMES AREA, PROCEED AND TURN RSECTION AND TURN RIGHTTO POLICE TOWARD SIX, ZAMAZAMA, PROCEED TILL D AND TURN LEFT TO EMPOMPINI, TURN LEFT HIGH SCHOOL TURN LEFT AND TURN RIGHT ION, PROCEEDTILL EGAGASINI GENERAL ANA GENERAL DEALER PROCEED AND TURN WCASTLE ROAD.TO NEWCASTLE.(A) PROCEED STLEROAD TILL N11 (NATIONAL ROAD)TURN TO ALLEN STREET AND TURN LEFT TOKIRKLAND WCASTLE TERMINUS AND RETURN.(B) 4) NEWCASTLEROAD TILL INTERSECTION TILL THE LEFT OFF-RAMP TO ALBERT WESSEL D TURN RIGHT TOLADYSMITH ROAD,ALLEN RKLAND STREET TURN RIGHT TO RETURN ALONG THE RESERVE ROUTE NG OFF ON THE N34 AND N11.
12.2	BRIDGE ( INVERNE CROSS M TILL BLAC	DF NTENDEKA RIVER. CONTINUE AND MO' SS AREA. PROCEED TILL SKRAAM AREA N IBABANE RIVER NEAR SPOOKMILL FARM /	VE BE NEAR   AND P PRIMA	RAMLAN STORE AND PROCEED TILL YOU PROCEED TILL SPRINGBOKLAAGTE, PROCEED ARY SCHOOL AND KILKEEL PRIMARY SCHOOL,
12.3	INTO MUI INTO R23 CONTINU SAME RC	RCHISON STREET RIGHT INTO ALLEN STR RIGHT INTO UTRECHT ROAD RIGHT INTO E ALONG KERK STREET TO THE STATION DUTE.TIME TABLE : AS AND WHEN REQUIP N NEWCASTLE AND VRYHEID NO PERSON	EET C R34 L TAXI RED T/	EWCASTLE JOIN VOORTREKKER STREET LEFT CONTINUE ALONG LADYSMITH ROAD,LEFT LEFT AT BLOOD RIVER TO R34 INTO VRYHEID RANK IN VRYHEID AND RETURN OVER THE ARIFF : AS PER AGREEMENT RESTRICTION : LL BEPICKED UP AND ALSO BETWEEN VRYHEID



Department: Transport **Province of KwaZulu-Natal**  GAZETTE LGKZNG14-2017-JUL REGION: ALL

12.4 FROM SECTION C OSIZWENI (BOB?S SHOPPING COMPLEX).ROUTES"(A) TURN LEFT TO KHUZANI SHOPPING COMPLEX ON THE INTERSECTION TURN LEFT TO MSOMI, PROCEED AND TURN RIGHT TO MAKHANYA ROAD, PROCEED TILL INTERSECTION AND TURN RIGHT TO FIVE STAR SHOPPING CENTRE. TURN LEFT TO XOLANI HIGH SCHOOL ROAD, PROCEED TILL INTERSECTION AND TURN RIGHT TO EMPOMPINI CENTRE THEN TURN LEFT TO (R34) NEWCASTLE ROAD.""(B) TURN RIGHT TO LONG HOMES AREA, PROCEED AND TURN LEFT TO TÓP RANK, PROCEED UNTIL VALLEY CAFÉ INTERSECTION AND TURN RIGHT TO POLICE STATION ROAD AND ON THE INTERSECTION TURN LEFT TO WARD SIX, ZAMAZAMA, PROCEED TILL MAKHASANA INTERSECTION AND TURN RIGHT, PROCEED AND TURN LEFT TO EMPOMPINI, TURN LEFT TO (R34) NEWCASTLE ROAD (C) PROCEED TO OSIZWENI HIGH SCHOOL TURN LEFT AND TURN RIGHT TO TOP RANK, PROCEED TILL VALLEY CAFÉ INTERSECTION, PROCEED TILL EGAGASINI GENERAL DEALER, PHUMLA MQASHI GENERAL DEALER, MAKHASANA GENERAL DEALER, PROCEED AND TURN LEFT TO EMPOMPINI AREA AND TURN LEFT TO (R34) NEWCASTLE ROAD. "TO NEWCASTLE."A) PROCEED FROM MATHUKUSA INTERSECTION WITH (R34) NEWCASTLE ROAD TILL N11 (NATIONAL ROAD) TURN TO LEFT TO N11 THEN TURN RIGHT TO LADYSMITH ROAD, ALLEN STREET AND TURN LEFT TO KIRKLAND STREET TURN RIGHT TO VOORTREKKER ROAD AND TO NEWCASTLE TERMINUS AND RETURN.""B) PROCEED FROM MATHUKUSA INTERSECTION WITH (R34) NEWCASTLE ROAD TILL INTERSECTION TURN RIGHT TO N11 (NATIONAL ROAD) AND PROCEED TILL THE LEFT OFF-RAMP TO ALBERT WESSEL DRIVE AND PROCEED TO THE THIRD INTERSECTION AND TURN RIGHT TO LADYSMITH ROAD, ALLEN STREET AND TURN LEFT TO EITHER MURCHISON OR KIRKLAND STREET, TURN RIGHT TO VOORTREKKER ROAD TO NEWCASTLE TERMINUS AND RETURN ALONG THE REVERSE ROUTE TO OSIZWENI. 12.5 NEWCASTLE SUBURBS (EMAKHISINI) ROUTES CONDITIONS: PASSENGERS ARE LOADED AND OFF-LOADED ANYWHERE AT THEIR REQUEST STARTING POINT NEWCASTLE TERMINUS FROM TERMINUS TURN LEFT TO VOORTREKKER ROAD AND TURN LEFT TO ALLEN STREET. PROCEED UNTIL DRAKENSBERG ROAD INTERSECTION AND TURN RIGHT TO DRAKENSBERG ROAD, PROCEED AND TURN LEFT TO TUGELA DRIVE AND TURN RIGHT TO VON ECK STREET, TURN LEFT TO AQUA-MARINE STREET AND TURN RIGHT TO AMETHYS STREET TURN RIGHT TO DRAKENSBERG ROAD, ON THE INTERSECTION TURN TO VICTORIA ROAD, PROCEED TILL HARDWICK STREET INTERSECTION AND TURN RIGHT TO MURCHISON ON THE SECOND INTERSECTION TURN RIGHT TO VOORTREKKER STREET, PROCEED TILL NEWCASTLE TERMINUS. 12.6 FROM TERMINUS TURN LEFT TO VOORTREKKER STREET AND TURN LEFT TO KIRKLAND STREET AND TURN LEFT TO ALLEN STREET. PROCEED TILL OFF-RAMP AND TURN LEFT TO N11 (NATIONAL ROAD) TO VOLKSRUST (NO PICKING UP OR DROPPING OFF IN VOLKRUST). FROM N11 PROCEED TILL LANGSNEK STREET, VOLKSRUST. PROCEED TILL JOUBERT STREET AND TURN LEFT TO DAN PIENAAR STREET AND TURN RIGHT TO R23 TO STANDERTON (NO PICKING UP OR DROPPING OFF IN STANDERTON). PROCEED TILL BOTHA STREET, STANDERTON. PROCEED TILL HANDEL STREET AND PROCEED TILL LOMBARD STREET AND TURN LEFT TO R23 TO HEIDELBERG (NO PICKING UP OR DROPPING OFF IN HEIDELBERG), R42 PAST NIGEL, R51 TO SPRINGS, PROCEED AND TURN LEFT TO N17 AND TURN LEFT TO R29 TO SPRINGS AND TURN LEFT TO ERMELO ROAD. PROCEED TILL SECOND AVENUE TURN RIGHT TO SPRINGS TAXI RANK (DROP OFF ON FORWARD JOURNEY ONLY). FROM THERE TURN RIGHT TO FIRST STREET AND TURN RIGHT TO SECOND STREET AND TURN LEFT TO FOURTH AVENUE AND PROCEED TILL R29. PROCEED TILL R51 TO BENONI AND TURN RIGHT TO PAUL KRUGER AND TURN LEFT TO MAIN REEF ROAD AND TURN LEFT TO WILSTEARD AVENUE AND TURN LEFT TO HARPUR EVE STREET AND TURN RIGHT TO BENONI STATION TAXI RANK. FROM BENONI STATION TAXI RANK TURN TO LUTON ROAD AND TURN RIGHT TO LIVERPOOL ROAD AND TURN LEFT TO LANCASTER ROAD, TURN RIGHT TO BIRMINGHAM ROAD TURN RIGHT TO LINCOLN STREET TURN LEFT TO COMMISSIONER STREET AND TURN LEFT TO VAN DYK ROAD. TURN RIGHT TO BARRY MARAIS ROAD AND TURN RIGHT TO R23 TO HEIDELBERG, RETURN VIA SAME ROADS AS FORWARD JOURNEY VIA HEIDELBERG, STANDERTON, VOLKSRUST. 12.7 (A)OSIZWENI TO KWA MADAKANE TERMINUS. FROM TOP RANK MOVE BETWEEN OSIZWENI AND LEKKERWATER AREA TILL YOU CROSS NTENDEKA RIVER PROCEED TO MOVE BETWEEN MAFAHLAWANE AND KWA MHLABA AREA AND PROCEED TILL SKAAN AREA VIA RAMLAAN STORE TILL YOU CROSS MBABANE RIVER AND PROCEED TO MOVE BETWEEN SPOOKMILL AND SPRINGBOKLAAGTE PROCEED TILL BLACKBANL SCHOOL AREA FAIRBREEZE EMFUNDWENI AREA PROCEED TILL ANNIEVALE AREA TILL KWA ? MADAKANE TERMINUS AND RETURN TO OSIZWENI.



Department:

Transport Province of KwaZulu-Natal



#### 12.8 OSIZWENI TO MADADENI.

FROM SECTION C OSIZWENI (BOB?S SHOPPING COMPLEX) TURN LEFT TO KHUZANI SHOPPING COMPLEX ON THE INTERSECTIONB TURN LEFT TO MSOMI PROCEED AND TURN RIGHT TO KWA ? MAKHANYA ROAD PROCEED AND TURN RIGHT TO FIVES STAR SHOPPING CENTRE TURN LEFT XOLANI HIGH SCHOOL, PROCEED TILL INTERSECTIO AND TURN RIGHT TO EMPOMPINI CENTRE THEN TURN LEFT TO R34 ROAD TO NEWCASTLE PROCEED STRAIGHT TO SEVENTIEN, THEKU NINE MILES AND PROCEED TILL ON THE INTERSECTION TURN RIGHT TO MADADENI INDUSTERIAL AREA ROAD PROCEED TILL INDUSTRIAL AREA SECTION AND PROCEED BETWEEN SECTION 6 AND INDUSTRIAL AREA PROCEED TILL SECTION 6 AND SECTION 7 INTERSECTION AND TURN LEFT TO SECTION 6 BOUNDARY ROAD BETWEEN SECTION 6 AND SECTION 7 PROCEED VIA MADODA SHOPPING COMPLEX AND TURN LEFT TO AMAZULU HIGH SCHOOL ROAD AND ON THE INTERSECTION TURN RIGHT AND PROCEED TILL MADADENI HOSPITAL AND ZENZELE SHOPPING COMPLEX ON THE INTERSECTION TURN RIGHT AND PROCEED TILL INTERSECTION TURN LEFT TO MADADENI SHOPPING CHECKERS AREA AND PROCEED TILL CLINIC INTERSECTION AND TURN LEFT BETWEEN SECTION 2 AND 3 ROAD TILL INTERSECTION AND TURN LEFT TO MAGISTRATE ROAD AND PROCEED TILL MAGISTRATE AREA AND RETURN TO OSIZWENI(B). ON MADADENI I9NDUSTRIAL AREA INTERSECTION TURN LEFT TO MADADENI BOUNDARY ROAD AND PROCEED TILL MADADENI HOSPITAL INTERSECTION AND TURN RIGHT TO MADADENI HOSPITAL AND PROCEED TILL ZENZELE COMPLEX INTERSECTION AND PROCEED TILL INTERSECTION AND TURN LEFT TO CHECKERS ROAD AND PROCEED TILL CLINIC INTERSECTION AND TURN LEFT BETWEEN SECTION 2 AND 3 ROAD TILL INTERSECTION AND TURN LEFT TO MAGISTRATE AREA AND RETURN TO OSIZWENI.(C). AT THEKU INTERSECTION TURN RIGHT TO BLAAWBOSCH AREA AND PROEED BETWEEN BLAAWBOSCH AND SECTION 7 ROAD ON THE INTERSECTION TURN LEFT TO SECTION 7 ROAD PROCEED TILL SECTION 6 AND SEVEN INTERSECTION ON AND TURN RIGHT TO BOUNDARY ROAD PROCEED VIA MADODA SHOPPING COMPLEX AND TURN LEFT TO AMA-ZULU HIGH SCHOOL ROAD AND ON INTERSECTION TURN RIGHT TILL INTERSECTION TURN RIGHT AND PROCEED AND TURN LEFT TO CHECKERS ROAD AND PROCEED TILL CLINIC INTERSECTION AND TURN LEFT BETWEEN SECTION 2 AND 3 ROAD PROCEED TILL INTERSECTION AND TURN LEFT TO MAGISTRATE ROAD PROCEED TILL MAGISTRATE AREA AND RETURN TO OSIZWENI.

			<b>transport</b> Department: Transport Province of KwaZulu-Natal			GAZETTE LGKZNG14-2017-JUL REGION: ALL
1)	Ар	plication N	lumber: APP0090196	2)	Gazette Number: LG	KZNG14-2017-JUL
3)	ID	NO. 80080	N MCHUNU 75722087 ESTCOURT DISTRICT TAXI ASSOCIATION	4)	Applicant Address: PO BOX 1426 ESTCOURT KWAZULU-NATAL 3310	
5)			nce Holder: NOT APPLICABLE APPLICABLE	6)	Existing Licence Ho NOT APPLICABLE	lder Address:
7)	Ту	pe of appli	cation: NEW OPERATING LICENCE	8)	Operating Licence N	umber: NOTAVAILABLE
9)	Ve	hicle Type	: MINIBUS	10)	1 X 15 (SEATED) + 0	(STANDING)
11)	Re	gion: UTH	UKELA			
12.1		WEMBEZI	TO ESCOURT			
		RANK, INT LOCKSLO AND TURI INTO MAF	APPROVED TAXI RANK IN WEMBEZI TO AI TO LONGHOMES, MAHHASHINI, KHWEZI, V Y, NEWLANDS, LOADING AND OFFLOADIN N INTO C SECTION LOADING AND OFFLOA RTIN ROAD, HELLET ROAD, CONNOR STRE K, OFFLOADING AND LOADING AND RETU	. Q. D IG DING ET AN	EPO, FIVE ROOM, NK TURN RIGHT INTO P2 ND TURN LEFT INTO P	WEZELA, TURN LEFT TO 29 NTABAMHLOPHE ROAD ALEXANDRA STREET INTO
		32.1. ALTE	ERNATIVE ROUTE			
		PHILLIP S	9 NTABAMHLOPHE ROAD, INTO HARRY MII TREET, AND TURN RIGHT INTO ALEXANDF AND RETURN THE FORWARD ROUTE IN R	RA ST	REET INTO TAXI RAN	
		SETTING	DOWN AND PICKING UP PASSENGERS:			
		STREET 2. NARRO 3. MASON 4. MASON	FACTORY ROAD R103 INTO CONNOR STF INTO TAXI RANK. WTEX INTO LOSKOP ROAD. IITE INTO BROOMCLIFFE ROAD. IITE INTO BANK ROAD. C INTO BANK ROAD.	REET I	NTO ALEXANDRA	

			<b>transport</b> Department: Transport Province of KwaZulu-Natal			GAZETTE LGKZNG14-2017-JUL REGION: ALL
1)	Ар	plication N	lumber: APP0090197	2)	Gazette Number: LG	KZNG14-2017-JUL
3)	ID	NO. 80080	N MCHUNU 75722087 ESTCOURT DISTRICT TAXI ASSOCIATION	4)	Applicant Address: PO BOX 1426 ESTCOURT KWAZULU-NATAL 3310	
5)			nce Holder: NOT APPLICABLE APPLICABLE	6)	Existing Licence Ho NOT APPLICABLE	lder Address:
7)	Ту	pe of appli	cation: NEW OPERATING LICENCE	8)	Operating Licence N	umber: NOTAVAILABLE
9)	Ve	hicle Type	: MINIBUS	10)	1 X 15 (SEATED) + 0	(STANDING)
11)	Re	gion: UTH	UKELA			
12.	1	WEMBEZI	TO ESCOURT			
		RANK, IN LOCKSLO AND TURI INTO MAF	APPROVED TAXI RANK IN WEMBEZI TO A TO LONGHOMES, MAHHASHINI, KHWEZI, V Y, NEWLANDS, LOADING AND OFFLOADIN N INTO C SECTION LOADING AND OFFLOA RTIN ROAD, HELLET ROAD, CONNOR STRE K, OFFLOADING AND LOADING AND RETU	. Q. D G DING ET AN	EPO, FIVE ROOM, NK TURN RIGHT INTO P2 ND TURN LEFT INTO P	WEZELA, TURN LEFT TO 29 NTABAMHLOPHE ROAD ALEXANDRA STREET INTO
		32.1. ALTE	ERNATIVE ROUTE			
		PHILLIP S	9 NTABAMHLOPHE ROAD, INTO HARRY MI TREET, AND TURN RIGHT INTO ALEXANDF AND RETURN THE FORWARD ROUTE IN R	RA ST	REET INTO TAXI RAN	D, ALBERT STREET, K. OFFLOADING,
		SETTING	DOWN AND PICKING UP PASSENGERS:			
		STREET 2. NARRO 3. MASON 4. MASON	FACTORY ROAD R103 INTO CONNOR STF INTO TAXI RANK. WTEX INTO LOSKOP ROAD. IITE INTO BROOMCLIFFE ROAD. IITE INTO BANK ROAD. C INTO BANK ROAD.	REET I	NTO ALEXANDRA	

			<b>transport</b> Department: Transport Province of KwaZulu-Natal		<b>GAZETTE</b> LGKZNG14-2017-JU REGION: ALL	L
1)	Ар	plication N	lumber: APP0090207	2)	Gazette Number: LGKZNG14-2017-JUL	
3)	ID As	NO. 65072	T MADLALA 30344085 ZAMOKUHLE TAXI ASSSOCIATION (PORT	4)	Applicant Address: P.O BOX 181 SHELLY BEACH 4265	
5)	Existing Licence Holder: A MADLALA ID NO. 6712245662089			6)	Existing Licence Holder Address: P O BOX 181 SHELLY BEACH PORT SHEPSTONE KWA-ZULU NATAL 4265	
7)	Ту	pe of appli	cation: DECEASED TRANSFER	8)	Operating Licence Number: LGKZN1003000265	
9)	Ve	hicle Type	: MINIBUS	10)	1 X 15 (SEATED) + 0 (STANDING)	
11)	Re	gion: UGU	-OGWINI			
12.1		UMKOMA/ BROOK S	AS, AMANZIMTOTI JOINING JOURNEY ROA	D TO	2 TO HIBBERDENE LOAD HIBBERDENE, FA OFF LOAD ISIPHINGO, REUNION, WEMA T OFFLOAD, UMTHWALUME, HIBBERDENE	0
12.2		2. PORT S	HEPSTONE TO UMZINTO			
		ROAD TO	EPSTONE TAXI RANK ALONG RYDER STRE UMZINTO TAXI RANK RETURN TO PORT S ENE DIRECT TO PORT SHEPSTONE TAXI F	HEPS		ELA
12.3		PORT SHE	EPSTONE TO MTATA			
	PORT SHEPSTONE TAXI RANK TO MANDELA DRIVE ALONG N2 IZINGOLWENI- HARDING- KOKSTAD OF LOAD MT AYLIFF, QUMBU, TSOLO, MT FREE TO UMTATA TO MADERIA STREET, AND RETURN TO POR SHEPSTONE. OFF LOAD PADDOCK, MURCHISON, BOBOYI, MARBURG BATES DIRECT TO PORT SHEPSTONE TAXI RANK.					
12.4		4. PORT S	HEPSTONE TO JOHANNESBURG.			
	PORT SHEPSTONE TAXI RANK TO RYDER STREET JOINING R102 TO HIBBERDENE TURN WINKELSPRUIT TO UMBUMBULU TO PIETERMARITZBURG TO N3 WEST JOHANNESBURG, INTO AND ALONG HARROW ROAD, ANDERSON STREET TO WANDERERS STREET TAXI RANK JOHANNESBURG AND RETURN.					

		<b>transport</b> Department: Transport <b>Province of KwaZulu-Natal</b>		<b>GAZETTE</b> LGKZNG14-2017-JUL REGION: ALL	
1)	Application I	Number: APP0090212	2)	Gazette Number: LGKZNG14-2017-JUL	
	ID NO. 61051	OSIZWENI UTRECHT B.TAXI	4)	Applicant Address: BOX 141897 MADADENI	
	ASSOCIATIC			2951	
	Existing Lice ID NO. NOT /	ence Holder: NOT APPLICABLE APPLICABLE	6)	Existing Licence Holder Address: NOT APPLICABLE	
7)	Type of appl	ication: NEW OPERATING LICENCE	8)	Operating Licence Number: NOTAVAILABLE	
9)	Vehicle Type	: MINIBUS	10)	1 X 14 (SEATED) + 0 (STANDING)	
11)	Region: AMA	JUBA			
12.1	RIGHT IN	GIZWENI TOP RANK P209, ONTO P296 TO ALLEN STREET, INTO KIRKLAND IS STREET TAXI RANK NEWCASTLE /	STREET, RIG	URN LEFT INTO MR483, LEFT INTO N11 ROAD GHT INTO VOORTREKKER STREET, RIGHT TC N.	
12.2	OSIZ9 ST RIGHT IN LEFT INT	REET, ONTO OSIZ7 STREET, TURN F TO N11 STREET, TURN LEFT INTO AI	RIGHT OSIZ5	Z8 STREET, INTO OSIZ10 STREET, TURN LEF 5 STREET, TURN LEFT INTO MR483, TURN SELS STREET, RIGHT INTO ALLEN STREET, ER STREET, RIGHT INTO TERMINUS STREET	
12.3	FROM OS	SIZWENI TOWNSHIP ALL UNITS TO M	ADADENI TO	OWNSHIP ALL SECTIONS AND RETURN.	
12.4	ONTO HA LINK STR	FROM NEWCASTLE TAXI RANK, RIGHT INTO SUTHERLAND STREET, RIGHT INTO KIRKLAND STREET, ONTO HATHORN STREET, LEFT PANORAMA DRIVE, LEFT BOUNDRY ROAD (LENNOXTON), RIGHT INTO LINK STREET, INTO HOSPITAL STREET, LEFT INTO SUTHERLAND STREET, RIGHT INTO TERMINUS STREET TAXI RANK NEWCASTLE AND RETURN.			
12.5	LEFT OAP			KIRKLAND STREET, RIGHT ALLEN STREET, SLS, RIGHT HARDWICK, LEFT ALLEN, LEFT	
12.6		WCASTLE TAXI RANK, LEFT KIRKLAI EE TAXI RANK AND RETURN.	ND RIGHT A	LLEN STREET RIGHT N11 LEFT R621 LEFT R6	
12.7		WCASTLE TAXI RANK, LEFT KIRKLAI TO CHURCH STREET TO PIETERMAF		ALLEN STREET, RIGHT N11, LEFT INTO N3 AXI RANK AND RETURN.	
12.8	STREET, VAN ECK	RIGHT INTO DRAKENSBERG, LEFT II STREET, LEFT INTO AQUAMARINE S	NTO TÚGELA STREET, RIG	T INTO KIRKLAND STREET, LEFT INTO ALLEN A STREET (INCANDU PARK), RIGHT INTO HJ GHT AMETHYST STREET, RIGHT GHT INTO ALLEN STREET TAXI RANK	
12.9		CE STREET LEFT INTO ALBERT STRE		ALLEN STREET, RIGHT N11, LEFT N3, LEFT FO UMGENI ROAD DURBAN TAXI RANK AND	
12.10		WCASTLE TAXI RANK, LEFT INTO KI LEFT TO R33 VRYHEID TAXI RANK A		GHT ALLEN STREET LEFT MR483 RIGHT R34 N.	
12.1 <i>′</i>		WCASTLE TAXI RANK, LEFT KIRKLAI IT DUMBE TAXI RANK IN PAULPIETEF		LLEN LEFT N11 LEFT MR483 RIGHT R34 LEFT ID RETURN.	
12.12		WCASTLE TAXI RANK LEFT KIRKLAN O NKANDE ROAD TO NQUTHU TAXI F		LLEN STREET LEFT N11 RIGHT MR483 RIGHT RETURN.	
12.1:	TURN LEI			ND STREET, TURN RIGHT INTO ALLEN STREE IGHT INTO R34, INTO THE TAXI RANK IN	
12.14		WCASTLE TAXI RANK, LEFT KIRKLAI 34 LEFT R33 ONTO R69 RIGHT INTO F		ALLEN STREET, LEFT N11, RIGHT MR483, NGOMA TAXI RANK AND RETURN.	
12.1		WCASTLE TAXI RANK, LEFT KIRKLA TO CHURCH STREET TO PIETERMAP		ALLEN STREET, RIGHT N11, LEFT INTO N3, AXI RANK AND RETURN.	

		<b>transport</b> Department: Transport Province of KwaZulu-Natal		GAZETTE LGKZNG14-2017-JUL REGION: ALL
1)	Application I	Number: APP0090219	2)	Gazette Number: LGKZNG14-2017-JUL
3)	Applicant: M ID NO. 55022 Association:		4)	Applicant Address: P O BOX 847 EMPANGENI 3880
5)	Existing Lice ID NO. 77111	ence Holder: BUHLE BHENGU 00308084	6)	Existing Licence Holder Address: P O BOX 1154 EMPANGENI 3880
7)	Type of appl	ication: NORMAL TRANSFER	8)	Operating Licence Number: LGKZN0703000858
9)	Vehicle Type	: MINIBUS	10)	1 X 15 (SEATED) + 0 (STANDING)
11)	Region: UTH	UNGULU		
12.1	UNIVERS TANNER ROAD, TU	ITY OF ZULULAND, STRAIGHT TO R102, ( ROAD, TURN RIGHT TO ZULUMET PARK,	CROSS I DRIVE I LEFT T	T (PICK UP AND DROP OFF PASSENGERS), ROAD TO EMPANGENI, TURN RIGHT TO BACK TO TANNER ROAD, TURN LEFT TO MAIN O CORMMERCIAL ROAD, TURN RIGHT TO
12.2		ST OFFICE KWA-DLANGEZWA (TAXI RAN GERS, STRAIGHT TO CROSS ROAD R102		INDO STREET, PICK UP AND DROP OFF KHAWINI AND RETURN TO KWA-DLANGEZWA.
12.3	ROAD R1	02, STRAIGHT TO ESIKHAWINI ROAD, TU RECTION OF JOHN ROSS HIGHWAY, DRI	JRN LEF	T, UNIVERSITY OF ZULULAND, TO CROSS T TO JOIN N2, TURN LEFT AGAIN TO THE AIGHT TO RICHARDSBAY CBD, ALTON ROAD

			<b>transport</b> Department: Transport Province of KwaZulu-Natal			GAZETTE LGKZNG14-2017-JUL REGION: ALL
1)	Ар	plication N	Number: APP0090220	2)	Gazette Number: LG	KZNG14-2017-JUL
3)	ĪD	NO. 71012	E MBONGWA 80378083 IMBALI 18,BB,& 14 TAXI ASSOCIATION	4)	Applicant Address: PO BOX214 PLESSISLAER 3216	
5)		isting Lice NO. 40012	nce Holder: MC MBONGWA 35157082	6)	Existing Licence Ho 159 GLEN ROAD MONTCLAIR DURBAN KWA-ZULU NATAL 4004	lder Address:
7)		<b>pe of appli</b> PERATING	cation: DECEASED TRANSFER AND NEW LICENCE	8)	Operating Licence N	umber: LKNKZN016492
9)	Ve	hicle Type	: MINIBUS TAXI	10)	1 X 9-16 (SEATED) +	0 (STANDING)
11)	Re	gion: UMG	GUNGUNDLOVU			
12.1		Route 1 IN	IBALI UNIT BB TO SLATTER STREET PIETE	ERMAF	RITZBURG	
		Sutherland Street, left From Slatt Edendale RESTRIC NO PICKII PIETERM	NG UP AND DROPPING OFF OFF ENROUTE ARITZBURG CENTRAL	igmark er Stre West into W	et Street, (Jabu Ndlovu et Taxi Rank Pietermar Street Taxi Rank, right /illowfontein Road to N WEEN UNIT BB AND F	i Street), left into Retief itzburg. into Loop Street, into 10 into Taxi Rank at Unit BB
12.2	2	Route 2 IN	IBALI UNIT 18 TO SLATTER STREET PIETE	RMAR	ITZBURG	
		Rank at Ui Road, righ Pietermari From Slatt Edendale	at Imbali Unit 18 along Road T3 into Willowfon nit BB along N1 road, into N10 road, into Willo t into Edendale Road, right into Longmarket S tz Street to destination at Slatter Street Rank F er Street Rank into Pietermaritz Street to Wes Road left into Sutherland, right into FJ Sithole TION STRICTION AS IN ROUTE 1	wfonte treet, ( Pietern t Stree	in Road,into FJ Sithole Jabu Ndlovu Street), le naritzburg. et Rank, into West Stree	Road, left into Sutherland ft into Retief Street, left into et, right into Loop Street, into

K			transport		C A ZETTE
2			Department:		GAZETTE
			Transport		
	ALL SISTERIO	SUIT	Province of KwaZulu-Natal		REGION: ALL
1)	Ар	plication N	Number: APP0090221	2)	Gazette Number: LGKZNG14-2017-JUL
3)	ID	plicant: ZE NO. 82122 sociation:		4)	Applicant Address: P O BOX 9846 VRYHEID KWAZULU NATAL 3100
5)	Existing Licence Holder: PC QWABE ID NO. 4910280292083			6)	Existing Licence Holder Address: P O BOX 1548 VRYHEID KWAZULU NATAL KWA-ZULU NATAL 3100
7)	Ту	pe of appli	cation: DECEASED TRANSFER	8)	Operating Licence Number: LKNKZN0112786
9)	Ve	hicle Type	: NOT AVAILABLE	10)	1 X 15 (SEATED) + 0 (STANDING)
11)	Re	gion: ZUL	ULAND		
12.1	12.1 Route 15 - JOHANNESBURG ROUTES From Railway Station, turn right into Stretch Crescent, to Church Street, into R34 and turn right into N Laingsnek Street, left into Joubert Street, then right again into Pienaar Street, in Volkrust, then continu past Standerton, passing Greylingstad then right to R51 passing Balfour to join N3 passing Heidelberg M2 West, turn into Rissik Street, into De Villiers, into Wanderers Street, Taxi Rank in Johannesburg. Return as per forward journey. TARIFFS: AS PER AGREEMENT			Pienaar Street, in Volkrust, then continue with R23 g Balfour to join N3 passing Heidelberg turn left to	
12.2		From Vryh right into F and return	R618, pass Ngome Police Station then turn righ	ad, turi	A n left into R66, continue with the same Road, turn R66, proceed along R66into Nongoma Taxi Rank
12.3			VRYHEID PLAZA TAXI RANK TO NEWCASTL	E	
			eid Taxi Rank into Church Street,into R33 turn ight and joining Allen Street, proceed into New		at Blood River, pass utrcht, then turn left into R23 Taxi Rank and return.
			urney: Same as forward journey.		
12.4		From Plaz with R66, 1	FROM VRYHEID PLAZA TAXI RANK TO MAH a Taxi Rank into Church Street, into R34 contii then turn right into Mahlabathini then proceed t urney: Same as forward journey.	nue wi	ith the same Road turn left into R66 and continue
12.5		1	FROM VRYHEID PLAZA TO EMPANGENI		
		From Vryh with the sa	eid Plaza Taxi Rank in Vryheid into Stretch Ci		nt, turn left into East Street into R34 and continue e the same Road and turn right into Empangeni
			urney: Same as forward journey.		
12.6	2.6 Route 4 - FROM VRYHEID PLAZA TO DURBAN From Vryheid Plaza Taxi Rank left into East Street into R34 and continue along R34, pass Melmoth joining pass Eshowe, pass Gingindlovu till join N2 proceed along N2, pass Ballito then Continue along the coast th left into Umgeni Road and turn right into Leopard Street then join Berea Road, continue into New Market tur Old Fort Road then turn left into Umgeni Road again into New Durban Station Taxi Rank and return.			pass Ballito then Continue along the coast then turn bin Berea Road, continue into New Market turn into	
40.7		1	urney: Same as Forward journey		
12.7		From Vryh	FROM VRYHEID PLAZA TO PONGOLA eid Plaza Taxi Rank into Stretch Crescent, turn long R69 then turn left in N2 and proceed until		nto R69, continue along R69, pass Louwsburg, ing Pongola Taxi Rank, and return.
	Return Journey: Same as Forward.				

	transport         Department:         Transport         Province of KwaZulu-Natal	<b>GAZETTE</b> LGKZNG14-2017-JUL REGION: ALL
12.8	Route 2 - FROM VRYHEID PLAZA TO PAULPIETTERSBURG From Vryheid Plaza Taxi Rank into Stretch Crescent Road, turn left into R69, turn I same road and turn right into Paulpiettersburg Taxi Rank and return. From Vryheid Plaza Taxi Rank, into Church Street, turn right into Emmet Street, joi road and turn right into Paulpiettersburg Taxi Rank and return. Return Journey: Same as Forward Journey.	
12.9	Route 1 - FROM VRYHEID PLAZA TAXI RANK TO DUNDEE From Vryheid Plaza Taxi Rank, turn right into Church Street, continue along Churcl R33, into and along R33, turn right into Dundee Taxi Rank and return. Return Journey: Same as Forward Journey.	h Street, join R34 becoming
12.10	ROUTE 16 CHARTER SERVICE:	
	FROM VRYHEID TAXI RANK TO POINTS WITHIN THE PROVINCE OF KWAZUL	U-NATAL AND RETURN.
12.11	<ul> <li>Route 0</li> <li>CONDITIONS:</li> <li>1. Passengers may be picked up and / or set down only at designated Taxi Rank o Bus Stops.</li> <li>2.On the In Bound Trip Durban, no passengers may be picked up en route from lead Durban Station Taxi Rank.</li> <li>3.On the return trip to Vryheid, no passengers may be set down until reaching Vryh 4.Entry or Ranking on private property is not permitted without written permission of must be supplied to the board.</li> <li>5.Without having entered into an agreement with other operator on a common route 88 (2)(B) of Act 22 of 2000, the picking up or setting down of passengers on such r such agreement must be supplied to the Board.</li> <li>6. Rank Permits are required for all Ranks, in particular for: Durban, Johannesburg Pongola.</li> <li>7.Picking up or setting down of passengers only permitted at Ranks and Authorised 8. Charter Service to be allocated only to INDEFINITE OPERATING LICENCES.</li> </ul>	aving Vryheid, until reaching the neid. If the landlord, a copy of which e, as contemplated by Section oute is not permitted. A copy of , Empangeni, Newcastle and

			<b>transport</b> Department: Transport Province of KwaZulu-Natal			GAZETTE LGKZNG14-2017-JUL REGION: ALL
1)	Ар	plication N	Number: APP0090222	2)	Gazette Number: LG	KZNG14-2017-JUL
3)	ĪD	<b>NO</b> . 71012	E MBONGWA 80378083 IMBALI 18,BB,& 14 TAXI ASSOCIATION	4)	Applicant Address: PO BOX214 PLESSISLAER 3216	
5)		isting Lice NO. 40012	ence Holder: MC MBONGWA 35157082	6)	Existing Licence Hol 159 GLEN ROAD MONTCLAIR DURBAN KWA-ZULU NATAL 4004	lder Address:
7)		pe of appli ERATING	ication: DECEASED TRANSFER AND NEW LICENCE	8)	Operating Licence N	umber: LKNKZN0121056
9)	Ve	hicle Type	: MINIBUS TAXI	10)	1 X 9-16 (SEATED) +	0 (STANDING)
11)	Re	gion: UMO	GUNGUNDLOVU			
12.1		Route 1 IN	IBALI UNIT BB TO SLATTER STREET PIETE	RMA	RITZBURG	
		Sutherland Street, left From Slatt Edendale RESTRIC NO PICKI	Rank at Unit BB along N1 Road, into N10 roa d road, right into Edendale Road, right into Lon into Pietermaritz Street to destination at Slatte er Street Taxi Rank into Pietermaritz Street to Road, left into Sutherland, right into FJ Sithole TION NG UP AND DROPPING OFF OFF ENROUTE ARITZBURG CENTRAL	igmark er Stre West into V	tet Street, (Jabu Ndlovu et Taxi Rank Pietermar Street Taxi Rank, right /illowfontein Road to N	i Street), left into Retief itzburg. into Loop Street, into 10 into Taxi Rank at Unit BB
12.2	:	Route 2 IN	IBALI UNIT 18 TO SLATTER STREET PIETE	RMAF	RITZBURG	
		Rank at U Road, righ Pietermari From Slatt Edendale RESTRIC	at Imbali Unit 18 along Road T3 into Willowfor nit BB along N1 road, into N10 road, into Willo t into Edendale Road, right into Longmarket S tz Street to destination at Slatter Street Rank F er Street Rank into Pietermaritz Street to Wes Road left into Sutherland, right into FJ Sithole TION STRICTION AS IN ROUTE 1	wfonte treet, ( Pietern t Stree	in Road,into FJ Sithole Jabu Ndlovu Street), le naritzburg. et Rank, into West Stree	Road, left into Sutherland ft into Retief Street, left into et, right into Loop Street, into

			<b>transport</b> Department: Transport <b>Province of KwaZulu</b>	-Natal			GAZETTE LGKZNG14-2017-JUL REGION: ALL
1)	Ар	plication N	lumber: APP0090228		2)	Gazette Number: LG	KZNG14-2017-JUL
3)	ID	NO. 84090	E DLAMINI 26065081 ZAKHELE TAXI OWNI	ERS ASSOCIATION	4)	Applicant Address: PO BOX1850 UMZINTO 4300	
5)			<b>nce Holder:</b> NOT APP APPLICABLE	LICABLE	6)	Existing Licence Ho NOT APPLICABLE	lder Address:
7)	Ту	pe of appli	cation: NEW OPERAT	ING LICENCE	8)	Operating Licence N	umber: NOTAVAILABLE
9)	Ve	hicle Type	: MINIBUS		10)	1 X 15 (SEATED) + 0	(STANDING)
11)	Re	gion: UGL	-OGWINI				
12.1			PROVED TAXI RANK / BAO, MPONDO AND S				
			IZINTO TAXI RANK RE DNG THE FORWARD I			O R612, AND RETURN	N TO KENTERTON TAXI
			PROVED TAXI RANK I ALONG THE FORWAR			T INTO R612 TO UMZ	INTO TAXI RANK AND
			PROVED TAXI RANK A ALONG THE, FORWAR			91, INTO R612 TO UM	ZINTO TAXI RANK AND
			PROVED TAXI RANK A ALONG THE, FORWAR			07, INTO R612 TO UM	ZINTO TAXI RANK AND
12.2		KENTERT	ON - DURBAN.				
		UMZINTO PROCEEL ALONG R WHICH BI PROCEEL INTO ALIO THE FOR	TAXI RANK (DROPPII ) TO THE GJ CROOKS 102, LEFT INTO D188, ECOMES THE N4 FRE ) TO RANK 292/4 OFF CE STREET, RIGHT IN WARD ROUTE IN REV	NG OFF ONLY) AND B HOSPITAL AT SCO RIGHT INTO N2 ANE EWAY, LEFT INTO M WARWICK AVENUE TO MARKET STREET ERSE.	RETUR TTSBUI D PROCI IOORE AND R T, PROC	N TO R612, LEFT INTO RGH (DROPPING OFF EED DIRECT TO DUF ROAD, RIGHT INTO W ETURN ALONG WARV CEED DIRECT INTO T	ONLY), PROCEED RBAN, ALONG THE N2, /ARWICK AVENUE AND WICK AVENUE, RIGHT HE M4, RETURN ALONG
12.3			PROVED TAXI RANK I D RETURN ALONG TH				TO HIGHFLATS TAXI
12.4		AND KWA UP AND S PROCEEL	MHLONGO, TURN IN	TO D336, PASS THR BJECT TO CONDITIC ROVED TAXI RANK,	OUGH   DN 5), P	ENDLINI EBOVU AND ROCEED ALONG D33	6, TURN LEFT INTO R612,

			transport Department:			GAZETTE
2	SUSSION OF	RE SAUE	Transport Province of KwaZulu-Natal			REGION: ALL
1)	Ар	plication N	lumber: APP0090229	2)	Gazette Number: LG	KZNG14-2017-JUL
3)	ĪD	plicant: SE NO. 84090 sociation:		4)	Applicant Address: P O BOX 57703 UMZINTO KWA-ZULU NATAL 4200	
5)			nce Holder: NOT APPLICABLE APPLICABLE	6)	Existing Licence Hol NOT APPLICABLE	der Address:
7)	Ту	pe of appli	cation: NEW OPERATING LICENCE	8)	Operating Licence N	umber: NOTAVAILABLE
9)	Ve	hicle Type	: MINIBUS	10)	1 X 15 (SEATED) + 0	(STANDING)
11)	Re	gion: UGU	-OGWINI			
12.1		BHOBHOE FROM UN RANK ALC FROM AP RETURN / FROM AP RETURN /	PROVED TAXI RANK AT KENTERTO ALONG BAO, MPONDO AND SIJAHILI, INTO AND AL IZINTO TAXI RANK RETURN TO R612, RIGH DNG THE FORWARD ROUTE IN REVERSE PROVED TAXI RANK IN KENTERTON D971, ALONG THE FORWARD, ROUTE IN REVERS PROVED TAXI RANK AT KENTERTON ALON ALONG THE, FORWARD ROUTE IN REVERS	ONG F IT INT RIGH SE NG D6 SE NG D3	R <sup>6</sup> 12 TO UMŻINTO TA O R612, AND RETURN T INTO R612 TO UMZI 91, INTO R612 TO UMI	XI RANK. I TO KENTERTON TAXI INTO TAXI RANK AND ZINTO TAXI RANK AND
12.2		2. FROM A UMZINTO PROCEEE ALONG R WHICH BE PROCEEE INTO ALIC	ON - DURBAN. APPROVED TAXI RANK AT KENTERTON AL TAXI RANK (DROPPING OFF ONLY) AND R D TO THE GJ CROOKS HOSPITAL AT SCOT 102, LEFT INTO D188, RIGHT INTO N2 AND ECOMES THE N4 FREEWAY, LEFT INTO MC D TO RANK 292/4 OFF WARWICK AVENUE A CE STREET, RIGHT INTO MARKET STREET, WARD ROUTE IN REVERSE.	ETUR TSBUI PROC ORE AND R	N TO R612, LEFT INT( RGH (DROPPING OFF EED DIRECT TO DUR ROAD, RIGHT INTO W ETURN ALONG WARV	D THE R102 AND ONLY), PROCEED BAN, ALONG THE N2, ARWICK AVENUE AND VICK AVENUE, RIGHT
12.3	1		PROVED TAXI RANK IN KENTERTON, RIGH D RETURN ALONG THE FORWARD ROUTE			TO HIGHFLATS TAXI
12.4	ļ	AND KWA UP AND S PROCEED	PROVED TAXI RANK AT KENTERTON ALON MHLONGO, TURN INTO D336, PASS THRC ETTING DOWN IS SUBJECT TO CONDITION TO IFAFA GATEAPPROVED TAXI RANK, C D ROUTE IN REVERSE	UGH   N 5), P	ENDLINI EBOVU AND ROCEED ALONG D33	ETIYENI (PICK 6, TURN LEFT INTO R612,

		<b>transport</b> Department: Transport Province of KwaZulu-Natal		GAZETTE LGKZNG14-2017-JUL REGION: ALL
1)	Application I	Number: APP0090239	2)	Gazette Number: LGKZNG14-2017-JUL
3)	ID NO. 78062	KWAMNYANDU TAXI OWNERS	4)	Applicant Address: U238 MORNING GUMEDE DRIVE DURBAN 4031
5)	Existing Lice ID NO. 60112	ence Holder: AB MAJOLA 285827086	6)	Existing Licence Holder Address: BB 454 UMLAZI TOWNSHIP UMLAZI, DURBAN KWAZULU-NATAL KWA-ZULU NATAL 4031
7)	Type of appl	ication: NORMAL TRANSFER	8)	Operating Licence Number: LKNKZN0155758
9)	Vehicle Type	: NOT AVAILABLE	10)	1 X 10 (SEATED) + 0 (STANDING)
11)	Region: NING	GIZMU 2		
12.1	KWAMNY ROUTE 1 1. FROM 2 DINIZULU RIGHT IN AND PRO ROUTE 2 2. FROM CHICAGC SPINAL R BHAMBA INTO MSC LEFT INTO PROCEED	Z RANK, JOIN SPINAL ROAD, TURN RIGHT I GROVE, TURN RIGHT INTO BHUBESI PL/ TO BOYI SIMELANE AVENUE, LEFT INTO I ICEED AS PER ROUTE 5. I Z RANK, JOIN SOUTH SPINAL ROAD, TUR O CRESCENT AA AND RETURN RIGHT INTO IOAD, TURN INTO BHAMBATHA STREET, T THA STREET, TURN LEFT INTO JEQE LN,	ACE AA MUGAE RN RIG O SOU <sup>-</sup> TURN II TURN I MNYAN	A, TURN RIGHT INTO NGWENYA GROVE, TURN BE ROAD, LEFT INTO SOUTH SPINAL ROAD HT INTO TH SPINAL ROAD TO CC SECTION, SOUTH NTO SHAKA CIRCLE (BB). TURN RIGHT INTO RIGHT INTO MAFUKUZELA STREET, TURN LEFT DU ROAD, TURN RIGHT INTO NANDI ROAD,
12.3	3. FROM 2 RETURN ROAD, TU INTO MR	ALONG ROAD 2456, RIGHT INTO ROAD 24 JRN INTO (MR60), UMBUMBULU ROAD TO 60, RIGHT INTO ROAD 2103 U SECTION, T	403, RIC Y SEC URN LE	FT INTO ROAD 2456 INTO ROAD 2474 AND GHT INTO 107159, RIGHT INTO SOUTH SPINAL TION PHILANI AREA AND RETURN, TURN LEFT EFT INTO ROAD2108, RIGHT INTO MAYIBUYE YIBUYE DRIVE AND PROCEED AS PER ROUTE
12.4	4. FROM 1603, TUF RIGHT IN	I Z RANK JOIN MKHIWANE STREET, LEFT RN RIGHT INTO UMDLEBE ROAD, RIGHT II	NTO BA	MAYIBUYE DRIVE, TURN RIGHT INTO ROAD ANANA ROAD, LEFT JOIN UMDLEBE ROAD, TURN RIGHT, JOIN MANGOSUTHU HIGHWAY



Department: Transport Province of KwaZulu-Natal **GAZETTE** LGKZNG14-2017-JUL REGION: ALL

12.5	CLOS MAYII DRIVI PASS STRE	TE 5 ROM Z RANK, JOIN SOUTH SPINAL ROAD, LEFT INTO ROAD 2631 INTO KING SENZANGAKHONA SE AND RETURN RIGHT INTO SOUTH SPINAL ROAD, TURN RIGHT INTO ROAD 2403, INTO BUYE STREET, TURN LEFT INTO PHAMBILI ROAD, P SECTION, TURN RIGHT INTO MAYIBUYE E, TURN LEFT INTO ROAD 421 AND JOIN MANGOSUTHU HIGHWAY, V ROBOT, PASS EZIMBUZINI, S MSHIYENI HOSPITAL, PASS REUNION, JOIN M30, JOIN M4 FREEWAY TO DURBAN INTO WEST ET TO POINT ROAD, TURN LEFT INTO FIELD STREET, TURN LEFT INTO PINE STREET, ALONG SGATE TO MARKET, TO RANK 101/50 AND RETURN ALONG THE SAME ROUTE IN REVERSE. FROM Z RANK JOIN MKHIWANE STREET, LEFT INTO
	M, EF M, V DF IN	AYIBUYE DRIVE, TURN RIGHT INTO ROAD 1603, INTO PHRAIM MDALA INTO MAPHUMULO ROAD, RIGHT INTO ANGOSUTHU HIGHWAY TO SOUTH COAST ROAD PASS YEMA, MOBENI, CLAIRWOOD, LEFT INTO EDWIN SWALES VC RIVE RIGHT INTO SARNIA ROAD, INTO UMBILO ROAD, RIGHT ITO BEREA ROAD, LEFT INTO WARWICK AVENUE, RIGHT ITO ALICE STREET, RIGHT INTO MARKET ROAD AND ROCEED TO MARKET RANK 101/50, AND RETURN.
	5.3.	FROM MANGOSUTHU HIGHWAY, RIGHT INTO ROAD NO. 12 AND PROCEED TURNING LEFT INTO EZIMBUZINI TAXI RANK OR PROCEED JOINING OLD SOUTH COAST ROAD, RIGHT INTO SOUTH COAST ROAD, PROCEED TO JOIN M4 INKOSI ALBERT LUTHULI FREEWAY AND PROCEED TO RANK 101/50.
	5.4.	FROM MANGOSUTHU HIGHWAY TURN LEFT INTO OFF RAMP TO MSHIYENI HOSPITAL AND TURNING LEFT INTO AN ON RAMP TO MANGOSUTHU HIGHWAY INTO SOUTH COAST ROAD AND PROCEED TO THE M4 (INKOSI ALBERT LUTHULI FREEWAY).LEFT INTO MOORE ROAD OFF RAMP INTO WARWICK AVENUE, RIGHT INTO ALICE STREET, RIGHT INTO MARKET ROAD AND PROCEED TO RANK 101/50 ON MARKET ROAD.
	OR	
	5.5.	FROM M4 RIGHT INTO WEST STREET INTO POINT ROAD, RIGHT INTO BAY TERRACE, RIGHT INTO STANGER STREET, LEFT INTO ORDNANCE ROAD, INTO LEOPARD STREET, INTO WARWICK AVENUE, RIGHT INTO ALICE STREET, RIGHT INTO MARKET ROAD AND PROCEED TO RANK 101/50 ON MARKET ROAD AND RETURN SUBSTANTIALLY ALONG THE SAME ROUTE IN REVERSE.
	5.6.	FROM M4 LEFT INTO MOORE ROAD OFF RAMP INTO WARWICK AVENUE, RIGHT INTO ALICE STREET, RIGHT INTO GREY STREET, RIGHT INTO QUEEN STREET AND PROCEED TO RANK ON QUEEN OUTSIDE THE CATHEDRAL, RANK 101 AND RETURN SUBSTANTIALLY ALONG THE SAME ROUTE IN REVERSE .

		<b>transport</b> Department: Transport <b>Province of KwaZulu-Natal</b>		GAZETTE LGKZNG14-2017-JUL REGION: ALL
1)	Application N	lumber: APP0090247	2)	Gazette Number: LGKZNG14-2017-JUL
3)	Applicant: JV ID NO. 52060 Association:		4)	Applicant Address: P.O BOX 397 BERGVILLE 3350
5)	Existing Lice ID NO. NOT A	nce Holder: NOT APPLICABLE APPLICABLE	6)	Existing Licence Holder Address: NOT APPLICABLE
7)	Type of appli	cation: NEW OPERATING LICENCE	8)	Operating Licence Number: NOTAVAILABLE
9)	Vehicle Type	: MINIBUS	10)	1 X 15 (SEATED) + 0 (STANDING)
11)	Region: UTH	UKELA		
12.1	FROM HA			RN LEFT TO P30, TURN LEFT TO KINGSWAY, STREET, TURN LEFT TO BERGVILLE TAXI
12.2	FROM BE STREET, TURN INT STREET,	TURN RIGHT INTO TATHAM ROAD, TUF O P30 TURN LEFT INTO P110, TURN RI	RN RIGHT GHT INTC	IIGH STREET, TURN LEFT INTO SHARRAT INTO KINGSWAY, TURN RIGHT INTO P340, N11-1, TURN LEFT INTO MURCHISON NTO LYLLEL STREET, TURN RIGHT INTO
12.3	LEFT TO		<b>URN RIGI</b>	EET, TURN LEFT TO SHARRAT STREET, TURN HT TO N3, TURN LEFT TO HOWICK AVENUE, AND RETURN ON THE SAME ROUTE.

			<b>transport</b> Department: Transport Province of KwaZulu-Natal			GAZETTE LGKZNG14-2017-JUL REGION: ALL
1)	Ар	plication N	Number: APP0090257	2)	Gazette Number: LG	KZNG14-2017-JUL
3)	Ъ	NO. 71012	E MBONGWA 80378083 IMBALI 18,BB,& 14 TAXI ASSOCIATION	4)	Applicant Address: PO BOX214 PLESSISLAER 316	
5)		isting Lice NO. 40012	ence Holder: MC MBONGWA 35157082	6)	Existing Licence Hol 159 GLEN ROAD MONTCLAIR DURBAN KWA-ZULU NATAL 4004	der Address:
7)	Ту	pe of appli	ication: DECEASED TRANSFER	8)	Operating Licence N	umber: LKNKZN0119151
9) 11)			: NOT AVAILABLE GUNGUNDLOVU	10)	1 X 15 (SEATED) + 0	(STANDING)
12.1						
	Route 1 IMBALI UNIT BB TO SLATTER STREET PIETERMARITZBURG From Taxi Rank at Unit BB along N1 Road, into N10 road, into Willowfontein road, into FJ Sithole road, left into Sutherland road, right into Edendale Road, right into Longmarket Street, (Jabu Ndlovu Street), left into Retief Street, left into Pietermaritz Street to destination at Slatter Street Taxi Rank Pietermaritzburg. From Slatter Street Taxi Rank into Pietermaritz Street to West Street Taxi Rank, right into Loop Street, into Edendale Road, left into FJ Sithole into Willowfontein Road to N10 into Taxi Rank at Unit BE RESTRICTION NO PICKING UP AND DROPPING OFF OFF ENROUTE BETWEEN UNIT BB AND RANK IN PIETERMARITZBURG CENTRAL					Street), left into Retief itzburg. Into Loop Street, into 10 into Taxi Rank at Unit BB
12.2	2	Route 2 IN	IBALI UNIT 18 TO SLATTER STREET PIETE	RMAR	ITZBURG	
		Route 2 IMBALI UNIT 18 TO SLATTER STREET PIETERMARITZBURG From rank at Imbali Unit 18 along Road T3 into Willowfontein Road from here same route as Route 1: From Taxi Rank at Unit BB along N1 road, into N10 road, into Willowfontein Road,into FJ Sithole Road, left into Sutherland Road, right into Edendale Road, right into Longmarket Street, (Jabu Ndlovu Street), left into Retief Street, left into Pietermaritz Street to destination at Slatter Street Rank Pietermaritzburg. From Slatter Street Rank into Pietermaritz Street to West Street Rank, into West Street, right into Loop Street, into Edendale Road left into Sutherland , right into FJ Sithole into Willowfontein Road into T3 to rank in Unit 18 RESTRICTION SAME RESTRICTION AS IN ROUTE 1				

			<b>transport</b> Department: Transport Province of KwaZulu-Natal			GAZETTE LGKZNG14-2017-JUL REGION: ALL
1)	Ар	plication N	lumber: APP0090258	2)	Gazette Number: LG	KZNG14-2017-JUL
3)	ID As	NO. 63100	M NDWALANE 50577086 ZAMOKUHLE TAXI ASSSOCIATION (PORT	4)	Applicant Address: PO BOX 43 IZOTSHA 4242	
5)		isting Lice NO. 54072	nce Holder: VJ NDWALANE 95444089	6)	Existing Licence Hol PO BOX 1407 PORT SHEPSTONE KWAZULU-NATAL KWA-ZULU NATAL 4240	der Address:
7)		<b>pe of appli</b> ANSFER	cation: RENEWAL AND DECEASED	8)	Operating Licence N LGKZN1003000383	umber:
9)	Ve	hicle Type	: MINIBUS	10)	1 X 15 (SEATED) + 0	(STANDING)
11)	Re	gion: UGU	-OGWINI			
12.1		UMKOMA/ BROOK S	EPSTONE ALONG RYDER STREET JOINING AS, AMANZIMTOTI JOINING JOURNEY ROA TREET 61, AND RETURN TO PORT SHEPST EPSTONE TAXI RANK RYDER STREET.	D TO	OFF LOAD ISIPHINGC	, REUNION, WEMA TO
12.2		2. PORT S	HEPSTONE TO UMZINTO			
		ROAD TO	EPSTONE TAXI RANK ALONG RYDER STRE UMZINTO TAXI RANK RETURN TO PORT S ENE DIRECT TO PORT SHEPSTONE TAXI R	HEPS		
12.3		PORT SHE	EPSTONE TO MTATA			
		PORT SHEPSTONE TAXI RANK TO MANDELA DRIVE ALONG N2 IZINGOLWENI- HARDING- KOKSTAD OFF LOAD MT AYLIFF, QUMBU, TSOLO, MT FREE TO UMTATA TO MADERIA STREET, AND RETURN TO PORT SHEPSTONE. OFF LOAD PADDOCK, MURCHISON, BOBOYI, MARBURG BATES DIRECT TO PORT SHEPSTONE TAXI RANK.				
12.4		4. PORT S	HEPSTONE TO JOHANNESBURG.			
		PORT SHEPSTONE TAXI RANK TO RYDER STREET JOINING R102 TO HIBBERDENE TURN WINKELSPRUIT TO UMBUMBULU TO PIETERMARITZBURG TO N3 WEST JOHANNESBURG, INTO AND ALONG HARROW ROAD, ANDERSON STREET TO WANDERERS STREET TAXI RANK JOHANNESBURG AND RETURN.				

			<b>transport</b> Department: Transport Province of KwaZulu-Natal		GAZETTE LGKZNG14-2017-JUL REGION: ALL
1)	Ар	plication N	lumber: APP0090263	2)	Gazette Number: LGKZNG14-2017-JUL
3)	ю	<b>NO</b> . 56012	- MTHEMBU 65234088 INTUTHUKO TAXI ASSOCIATION	4)	Applicant Address: BOX329 DANNHAUSER
					3080
5)			nce Holder: NOT APPLICABLE APPLICABLE	6)	Existing Licence Holder Address: NOT APPLICABLE
7)	Ту	pe of appli	cation: NEW OPERATING LICENCE	8)	Operating Licence Number: NOTAVAILABLE
9)	Ve	hicle Type	: MINIBUS	10)	1 X 15 (SEATED) + 0 (STANDING)
11)	Re	gion: AMA	JUBA		
12.1		FROM DA	USER TO DUNDEE: NNHAUSER TAXI RANK PASS STEELDRIFT ROAD TO DUNDEE TAXI RANK AND RETUR		D PASS HATTINGSPRUIT ENTER DUNDEE ON
12.2		FROM MB	E TO DANNHAUSER ABANE TAXI RANK TO DANNHAUSER ENT T PASS ANNIEVILLE T-JUNCTION PROCEE		EELDRIFT TURN LEFT PASS HILLTOP FARM MBABANE.
12.3			NNHAUSER TAXI PROCEED ENTER N11, T T, PROCEED ENTER ON ALLEN STREET		RIGHT PASS BALLENGEICH PASS KILBARCHEN XI RANK AND RETURN.
12.4		-	NNHAUSER TAXI RANK PROCEED ON MAF ASS BLATBACK ENTER LADYSMITH ON ALI	-	REET TO N11 TURN LEFT PASS SUNSET DAD TUIRN LEFT TO TAXI RANK AND RETURN.
12.5			ANYADU TAXI RANK TO DUNDEE PASS SH O TAXI RANK.	IONG\	VE NEW MINE ENTERS DUNDEE WILSONS
12.6			JSER TO VRYHEID FROM DANNHAUSER P. TAXI RANK AND RETURN.	ASSE	S DUNDEE, PASS TAY SIDE, STRAIGHT TO
12.7					RIGHT TO ENTER MAIN RAOD TO TO PASS RANK AND RETURN ALONG THE
12.8			UTHUKO TAXI RANK TO POINT WITHIN TH DOWN OF PASSENGERS EN ROUTE.	IE PRO	OVINCE OF KZN ONLY. NO PICKING UP OR
12.9		LUFORE E COLENSC PIETERM	ENTER LADYSMITH TURN LEFT PROCEED PASS ESTCOURT ON ULTRA CITY PASS I	to Pi Mooif	
12.1	0	FROM NY DANNHAL	ANYADU, TURN LEFT PROCEEDING TO HI JSER, TURN LEFT TO THE RANK AND RET	LLTOF URN S	P, TURN RIGHT ENTER MAIN ROAD TO AME ROUTE.

		<b>transport</b> Department: Transport <b>Province of KwaZulu-Natal</b>			GAZETTE LGKZNG14-2017-JUL REGION: ALL	
1)	Application N	lumber: APP0090267	2)	Gazette Number: LG	KZNG14-2017-JUL	
3)	Applicant: SF ID NO. 65043 Association:		4)	Applicant Address: P O BOX 329 DANNHAUSER KWAZULU-NATAL		
				3080		
5)	Existing Lice ID NO. NOT A	nce Holder: NOT APPLICABLE PPLICABLE	6)	Existing Licence Ho NOT APPLICABLE	lder Address:	
7)	Type of appli	cation: NEW OPERATING LICENCE	8)	Operating Licence N	lumber: NOTAVAILABLE	
9)	Vehicle Type	MINIBUS	10)	1 X 0 (SEATED) + 0 (	(STANDING)	
11)	Region: AMA	JUBA				
12.1	FROM DA	USER TO DUNDEE: NNHAUSER TAXI RANK PASS STEELDRIF ROAD TO DUNDEE TAXI RANK AND RETU		D PASS HATTINGSPR	RUIT ENTER DUNDEE ON	
12.2	FROM MB	E TO DANNHAUSER ABANE TAXI RANK TO DANNHAUSER EN T PASS ANNIEVILLE T-JUNCTION PROCE			T PASS HILLTOP FARM	
12.3		NNHAUSER TAXI PROCEED ENTER N11, T, PROCEED ENTER ON ALLEN STREET				
12.4		NNHAUSER TAXI RANK PROCEED ON MA ASS BLATBACK ENTER LADYSMITH ON A				
12.5	-	ANYADU TAXI RANK TO DUNDEE PASS S O TAXI RANK.	HONG	WE NEW MINE ENTER	RS DUNDEE WILSONS	
12.6		ISER TO VRYHEID FROM DANNHAUSER   TAXI RANK AND RETURN.	PASSE	S DUNDEE, PASS TAY	Y SIDE, STRAIGHT TO	
12.7	DANNHAU	FROM KILKILLIE PASS ANNIVILLE, PASS HILLTOP, TURN RIGHT TO ENTER MAIN RAOD TO DANNHAUSER, TURN LEFT TO DANNHAUSER STRAIGHT TO PASS RANK AND RETURN ALONG THE SAME ROUTE.				
12.8		UTHUKO TAXI RANK TO POINT WITHIN T DOWN OF PASSENGERS EN ROUTE.		OVINCE OF KZN ONL	Y. NO PICKING UP OR	
12.9	LUFORE E COLENSC PIETERM	FROM DANNHAUSER RANK, PROCEED TO N11 TURN LEFT PASS SUNSET HOTEL PASS BLATBACK LUFORE ENTER LADYSMITH TURN LEFT PROCEED TO PIETERS ENTER N11, TURN LEFT PASS COLENSO PASS ESTCOURT ON ULTRA CITY PASS MOOIRIVER PASS TOLLGATE PASS PIETERMARITZBURG, PINETOWN ENTER DURBAN ON BEREA ROADTURN LEFT ON ALBERT STREET TO WORBAN STATION TAXI RANK AND RETURN.				
12.1		ANYADU, TURN LEFT PROCEEDING TO H ISER, TURN LEFT TO THE RANK AND RE			R MAIN ROAD TO	

		<b>transport</b> Department: Transport <b>Province of KwaZulu-Natal</b>		GAZETTE LGKZNG14-2017-JUL REGION: ALL
1)	Application	Number: APP0090275	2)	Gazette Number: LGKZNG14-2017-JUL
3)	Applicant: T ID NO. 63080 Association		4)	Applicant Address: P.O. BOX 2701 MADADENI KWAZULU- NATAL 2940
5)		ence Holder: NOT APPLICABLE APPLICABLE	6)	Existing Licence Holder Address: NOT APPLICABLE
7)	Type of appl	ication: NEW OPERATING LICENCE	8)	Operating Licence Number: NOTAVAILABLE
9)	Vehicle Type	e: MINIBUS	10)	1 X 15 (SEATED) + 0 (STANDING)
11)	Region: AMA	AJUBA		
12.1	OSIZWEN INTERSE TILL INTE SCHOOL TURNLEF LEFT TO STATION MAKHAS, TO(R34)N TOTOP R DEALER, LEFT TO FROM MA LEFT TO STREET PROCEE TURN RIC DRIVE AN STREET, VOORTR TOOSIZW	CTIONTURN LEFT TO MSOMI, PROCEED A RESECTION AND TURN RIGHT FIVE STAR S ROAD, PROCEED TILLINTERSECTION AND TO (R34) NEWCASTLE ROAD.(B) TURN R TOPRANK, PROCEED UNTIL VALLEY CAFE ROAD AND ON THE INTERSECTION TURN ANA INTERSECTION ANDTURN RIGHT, PRO JEWCASTLE ROAD.(C) PROCEED TO OSIZV ANK, PROCEED TILL VALLEY CAFE INTERS PHUMLA MQASHI GENERAL DEALER, MAKI EMPOMPINIAREA AND TURN LEFT TO (R34 ATHUKUSA INTERSECTION WITH (R34) NEV N11 THEN TURNRIGHT TO LADYSMITH RO TURN RIGHT TO VOORTREKKER AND TO T D FROM MATHUKUSA INTERSECTION WITH GHT TO N11 (NATIONAL ROAD) ANDPROCE NDPROCEED TO THE THIRD INTERSECTION AND TURN LEFT TO EITHERMURCHISON O EKKER ROADTO NEWCASTLE TERMINUS A VENI.CONDITIONS: NO PICKING UP OR DRO	EFT 1 ND TU HOPP TURN IGHT INTER DEED VENI H SECTI HASAI VENI H SECTI HASAI ONEV H (R34 ED TI N AND R KIR ND R DPPIN	TO KHUZANI SHOPPING COMPLEX ON THE IRN RIGHT TO MAKHANYA ROAD, PROCEED PINGCENTRE, TURN LEFT TO XOLANI HIGH N RIGHT TO EMPOMPINI CENTRE THEN TO LONG HOMES AREA, PROCEED AND TURN RECTION AND TURN RIGHTTO POLICE TOWARD SIX, ZAMAZAMA, PROCEED TILL O AND TURN LEFT TO EMPOMPINI, TURN LEFT HIGH SCHOOL TURN LEFT AND TURN RIGHT ON, PROCEEDTILL EGAGASINI GENERAL NA GENERAL DEALER PROCEED AND TURN (CASTLE ROAD.TO NEWCASTLE.(A) PROCEED TLEROAD TILL N11 (NATIONAL ROAD)TURN TO LLEN STREET AND TURN LEFT TOKIRKLAND VCASTLE TERMINUS AND RETURN.(B) O) NEWCASTLEROAD TILL INTERSECTION LL THE LEFT OFF-RAMP TO ALBERT WESSEL O TURN RIGHT TOLADYSMITH ROAD,ALLEN KLAND STREET TURN RIGHT TO ETURN ALONG THE RESERVE ROUTE G OFF ON THE N34 AND N11.
12.2	BRIDGE ( INVERNE CROSS M TILL BLA		/E BE IEAR I AND P PRIMA	TWEEN MAFAHLAWANE AND (42) OR RAMLAN STORE AND PROCEED TILL YOU ROCEED TILL SPRINGBOKLAAGTE, PROCEED ARY SCHOOL AND KILKEEL PRIMARY SCHOOL,



Department: Transport **Province of KwaZulu-Natal**  **GAZETTE** LGKZNG14-2017-JUL REGION: ALL

12.3 OSIZWENI TO MADADENI.

FROM SECTION C OSIZWENI (BOB?S SHOPPING COMPLEX) TURN LEFT TO KHUZANI SHOPPING COMPLEX ON THE INTERSECTIONB TURN LEFT TO MSOMI PROCEED AND TURN RIGHT TO KWA ? MAKHANYA ROAD PROCEED AND TURN RIGHT TO FIVES STAR SHOPPING CENTRE TURN LEFT XOLANI HIGH SCHOOL, PROCEED TILL INTERSECTIO AND TURN RIGHT TO EMPOMPINI CENTRE THEN TURN LEFT TO R34 ROAD TO NEWCASTLE PROCEED STRAIGHT TO SEVENTIEN, THEKU NINE MILES AND PROCEED TILL ON THE INTERSECTION TURN RIGHT TO MADADENI INDUSTERIAL AREA ROAD PROCEED TILL INDUSTRIAL AREA SECTION AND PROCEED BETWEEN SECTION 6 AND INDUSTRIAL AREA PROCEED TILL SECTION 6 AND SECTION 7 INTERSECTION AND TURN LEFT TO SECTION 6 BOUNDARY ROAD BETWEEN SECTION 6 AND SECTION 7 PROCEED VIA MADODA SHOPPING COMPLEX AND TURN LEFT TO AMAZULU HIGH SCHOOL ROAD AND ON THE INTERSECTION TURN RIGHT AND PROCEED TILL MADADENI HOSPITAL AND ZENZELE SHOPPING COMPLEX ON THE INTERSECTION TURN RIGHT AND PROCEED TILL INTERSECTION TURN LEFT TO MADADENI SHOPPING CHECKERS AREA AND PROCEED TILL CLINIC INTERSECTION AND TURN LEFT BETWEEN SECTION 2 AND 3 ROAD TILL INTERSECTION AND TURN LEFT TO MAGISTRATE ROAD AND PROCEED TILL MAGISTRATE AREA AND RETURN TO OSIZWENI(B). ON MADADENI I9NDUSTRIAL AREA INTERSECTION TURN LEFT TO MADADENI BOUNDARY ROAD AND PROCEED TILL MADADENI HOSPITAL INTERSECTION AND TURN RIGHT TO MADADENI HOSPITAL AND PROCEED TILL ZENZELE COMPLEX INTERSECTION AND PROCEED TILL INTERSECTION AND TURN LEFT TO CHECKERS ROAD AND PROCEED TILL CLINIC INTERSECTION AND TURN LEFT BETWEEN SECTION 2 AND 3 ROAD TILL INTERSECTION AND TURN LEFT TO MAGISTRATE AREA AND RETURN TO OSIZWENI.(C). AT THEKU INTERSECTION TURN RIGHT TO BLAAWBOSCH AREA AND PROEED BETWEEN BLAAWBOSCH AND SECTION 7 ROAD ON THE INTERSECTION TURN LEFT TO SECTION 7 ROAD PROCEED TILL SECTION 6 AND SEVEN INTERSECTION ON AND TURN RIGHT TO BOUNDARY ROAD PROCEED VIA MADODA SHOPPING COMPLEX AND TURN LEFT TO AMA-ZULU HIGH SCHOOL ROAD AND ON INTERSECTION TURN RIGHT TILL INTERSECTION TURN RIGHT AND PROCEED AND TURN LEFT TO CHECKERS ROAD AND PROCEED TILL CLINIC INTERSECTION AND TURN LEFT BETWEEN SECTION 2 AND 3 ROAD PROCEED TILL INTERSECTION AND TURN LEFT TO MAGISTRATE ROAD PROCEED TILL MAGISTRATE AREA AND RETURN TO OSIZWENI. 12.4 OSIZWENI TO KWA MHI ABA FROM OSIZWENI SHOPPING COMPLEX (SCORE AND SHOPRITE STORE) TURN LEFT TO POLICE STATION AND PROCEED TILL VALLEY CAFÉ INTERSECTION AND TUN TO TOP RANK AND PROCEED AND TURN RIGHT AND MOVE BETWEEN LONGHOMES TO OSIZWENI HIGH SCHOOL PROCEED BETWEEN SECTION E AND D PROCEED VIA CJB SHOPPING COMPLEX PROCEED AND TURN RIGHT TO FULATHELA AREA PROCEED VIA INVERNESS PRIMARY SCHOOL, PROCEED BETWEEN FULATHELA VIA KWA ? MHLABA ROAD AND PROCEED TILL KWA ? MHLABA AREA AND RETURN TO OSIZWENI. 12.5 NEWCASTLE SUBURBS (EMAKHISINI) ROUTES CONDITIONS: PASSENGERS ARE LOADED AND OFF-LOADED ANYWHERE AT THEIR REQUEST. STARTING POINT NEWCASTLE TERMINUS FROM TERMINUS TURN LEFT TO VOORTREKKER ROAD AND TURN LEFT TO ALLEN STREET, PROCEED UNTIL DRAKENSBERG ROAD INTERSECTION AND TURN RIGHT TO DRAKENSBERG ROAD, PROCEED AND TURN LEFT TO TUGELA DRIVE AND TURN RIGHT TO VON ECK STREET, TURN LEFT TO AQUA-MARINE STREET AND TURN RIGHT TO AMETHYS STREET TURN RIGHT TO DRAKENSBERG ROAD, ON THE INTERSECTION TURN TO VICTORIA ROAD, PROCEED TILL HARDWICK STREET INTERSECTION AND TURN RIGHT TO MURCHISON ON THE SECOND INTERSECTION TURN RIGHT TO VOORTREKKER STREET, PROCEED TILL NEWCASTLE TERMINUS

12.6

GAZETTE

**REGION: ALL** 

LGKZNG14-2017-JUL



transport

BETWEEN VRYHEID AND NEWCASTLE.

Transport Province of KwaZulu-Natal

NEWCASTLE TO BENONI

FROM TERMINUS TURN LEFT TO VOORTREKKER STREET AND TURN LEFT TO KIRKLAND STREET AND PROCEED TILL INTERSECTION AND TURN LEFT TO ALLEN STREET, PROCEED TILL OFF- RAMP TO VOLKSRUST AND JOIN N11 NATIONAL ROAD PROCEED TILL LANGSNEK STREET IN VOLKSRUST PROCEED TILL JOUBERT STREET AND TURN LEFT TO DAN PIENAAR STREET AND TURN RIGHT TO R23 TO STANDERTON PROCEED TILL BOTHA STREET IN STANDERTON, PROCEED TILL HANDER STREET AND PROCEED TILL LOMBARD STREET AND TURN LEFT TO R23 TO HEILDBERG TURN TO KOC STREET AND TURN LEFT TO BOUMANN STREET AND TURN LEFT TO R50 TO LEANDRA. PROCEED AND TURN LEFT TO N17 AND TURN LEFT TO R29 TO SPRINGS AND TURN LEFT TO ERMELO ROAD, PROCEED TILL SECOND AVENUE AND TURN RIGHT TO TAXI ? RANK FROM THERE TURN RIGHT TO FIRST STREET AND TURN RIGHT TO SECOND STREET AND TURN LEFT TO FOURTH AVENUE. PROCEED TILL R29 AND PROCEED TILL R51 TO BENONI AND TURN RIGHT TO PAUL KRUGER AND TURN LEFT TO MAIN REEF ROAD AND TURN LFT TO WILSTAERD AVENUE TURN LEFT TO HARPUREVA STREET AND TURN RIGHT TO BENONI RANK NEAR THE STATION FROM BENONI TURN RIGHT TO LITON ROAD AND TURN RIGHT TO LIVERPOOL ROAD AND TURN LEFT TO LANCHESTER ROAD, TURN RIGHT TO BIRMINGHAM ROAD AND TURN RIGHT TOO LINCOLN STREET TURN LEFT TO COMMISSIONER STREET, TURN LEFT VAN DYK, TURN RIGHT TO BARRY MARIAS ROAD AND TURN RIGHT TO R23 TO HEILDBERG PROCEED TILL R51 TO FRANKFORD PROCEED AND TURN RIGHT TO N3 TO WARDEN. FROM WARDEN TURN RIGHT TO R103 AND TURN RIGHT R103 AND TURN RIGHT TO R31 TOP VERDE TURN RIGHT TO R34 TO NEWCASTLE ON INTERSECTION TURN RIGHT TO ALLEN STREET TURN RIGHT TO KIRKLAND ROAD AND TURN RIGHT TO VOORTREKKER STREET AND TURB RIGHT TO NEWCASTLE TERMINUS. 12.7 NEWCASTLE TO VRYHEID FROM SIZWE TAXI RANK IN NEWCASTLE JOIN VOORTREKKER STREET LEFT INTO MURCHISON STREET RIGHT INTO ALLEN STREET CONTINUE ALONG LADYSMITH ROAD, LEFT INTO R23 RIGHT INTO UTRECHT ROAD RIGHT INTO R34 LEFT AT BLOOD RIVER TO R34 INTO VRYHEID CONTINUE ALONG KERK STREET TO THE STATION TAXI RANK IN VRYHEID AND RETURN OVER THE SAME ROUTE. TIME TABLE : AS AND WHEN REQUIRED TARIFF : AS PER AGREEMENT RESTRICTION : BETWEEN NEWCASTLE AND VRYHEID NO PERSONS WILL BE PICKED UP AND ALSO

This gazette is also available free online at www.gpwonline.co.za

			<b>transport</b> Department: Transport Province of KwaZulu-Natal			GAZETTE LGKZNG14-2017-JUL REGION: ALL
1)	Applicat	ion l	Number: APP0090278	2)	Gazette Number: LG	KZNG14-2017-JUL
3)	<b>ID NO.</b> 7	3030	W MZILA 75739087 KEAST DRIFT TAXI OWNERS ASSOC.	4)	Applicant Address: 454 FREDERICK STR PRETORIA WEST PRETORIA KWA-ZULU NATAL 0183	REET
5)			ence Holder: NOT APPLICABLE APPLICABLE	6)	Existing Licence Hol NOT APPLICABLE	der Address:
7)	Type of a	appl	ication: NEW OPERATING LICENCE	8)	Operating Licence N	umber: NOTAVAILABLE
9)	Vehicle <sup>·</sup>	Туре	: MINIBUS	10)	1 X 15 (SEATED) + 0	(STANDING)
11)			ZINYATHI			
12.1	DURE JOIN	BAN CHL	E RANK OF R33 GREYTOWN ROUTE ON T ROAD ON THE SECOND ROBOT, TURN LEF IRCH STREET, TURN LEFT TO COMMERCIA PINETOWN AND DROP OUR PASSENGERS	T AN	D JOIN R33 PM BURG AD DIRECT TO N3, TU	ROAD STRAIGHT TO RN LEFT TO OLD MAIN
			NETOWN REJOIN N3 TO DURBAN AND DRO			
12.2	FROM KEATES DRIFT TO GREYTOWN AND RETURN FROM THE RANK OF R33 DUNDEE GREYTOWN ROUTE PICK AND DROP EMAWOZENI, INGOME, KWASHOBENI T JUNCTION OF ROAD R74 THEN TURN RIGHT JOIN DURBAN STREET TURN LEFT TO MAITLAND STREET TO SARGEAUNT STREET ON OFF LOAD PASSENGERS THERE SOME TIMES WE DELIVER PASSENGERS AROUND IN TOWN AND IN HOSPITAL AS WELL AS TO TAXI RANK IN SARGEAUNT STREET. TAKE PASSENGERS FROM GREYTOWI AND RETURN TO KEATES DRIFT AND DOING THE SAMETHING DONE WHEN GOING TO GREYTOWN. OF ARRIVAL TO KEATES DRIFT WE DELIVER PASSENGERS TO ESIPHONGWENI, FABENI, KOPI, EMBONGWENI WE TURN TO PASSENGERS TO KWANXAMALALA AND RETURN.				ROAD R74 THEN TURN INT STREET ON OFF IN TOWN AND IN GERS FROM GREYTOWN DING TO GREYTOWN. ON ABENI, KOPI,	
12.3			ATS DRIFT ON R33 DUNDEE ROAD PASS D ERG AND JOIN N3 TO AND PROCEED TO JO			
12.4	3. FR	OM I	KEATES DRIFT TO KRANSKOP			
	LEFT	ANE	ATES DRIFT TAXI RANK ON R33 DUNDEE F ) DROP PASSENGERS AT MVOZANA, DING URN BACK TO KEATS DRIFT.			
12.5	KEAT	ES [	DRIFT TO EMABOVINI.			
	-	UPH	ATS DRIFT TO TAXI RANK INTO R33 INTO E ULA KWAMTOLO AND PASS KWA-JELASI S URN.		- ,	,
12.6	5. FR	OM I	KEATES DRIFT TO MUDEN			
	MUDI	EN II	ATES DRIFT TAXI ON R33 TURN RIGHT ON NTO GREYTOWN ROAD TURN INTO MUDEN TO KEATES DRIFT.			
12.7	6. FR	OM I	KEATES DRIFT TO PITERMARITZBURG AND	D RET	URN	
	INTO NEW	FROM KEATES DRIFT TAXI RANK ON R33, INTO GREYTOWN ROAD, ON THE T-JUNCTION OF R33, TURN INTO R74, TURN RIGHT INTO DURBAN ROAD, ON THE SECOND ROBOT TURN LEFT JOIN R33 AND PASS NEWHARNOVER, MPOLWENI, DROP PASSENGERS, AND PROCEED TO PIETERMARITZBURG, INTO CHURCH STREET AND PROCEED TO PIETERMARITZBURG APPROVED TAXI RRANK AND RETURN.				
12.8	7. KE	ATE	S DRIFT TO TUGELA FERRY			
	FABE	ENI, ł	ATS DRIFT TAXI RANK ON R33, INTO DUNI KOPI, MZISHO, CHURCH OF SCOTLAND HC FERRY TAXI RANK AND RETURN.			

		transport			
2		<b>transport</b> Department:		GAZETTE	
		Transport		LGKZNG14-2017-JUL	
	ALASSINGINE SALVE	Province of KwaZulu-Natal		REGION: ALL	
1)	Application	Number: APP0090280	2)	Gazette Number: LGKZNG14-2017-JUL	
3)	Applicant: ID NO. 8212 Association	ZB QWABE 2210582089 1: VRYHEID TAXI ASSOCIATION	4)	Applicant Address: P O BOX 9846 VRYHEID KWAZULU NATAL 3100	
5)	Existing Lid ID NO. 4910	cence Holder: PC QWABE 0280292083	6)	Existing Licence Holder Address: P O BOX 1548 VRYHEID KWAZULU NATAL KWA-ZULU NATAL 3100	
7)	Type of app OPERATIN	Dication: DECEASED TRANSFER AND NEW	8)	Operating Licence Number: LKNKZN018470	
9)	Vehicle Typ	be: MINIBUS	10)	1 X 15 (SEATED) + 0 (STANDING)	
	Region: ZU				
12.1	<ul> <li>Route 15 - JOHANNESBURG ROUTES From Railway Station, turn right into Stretch Crescent, to Church Street, into R34 and turn right into N11 into Laingsnek Street, left into Joubert Street, then right again into Pienaar Street, in Volkrust, then continue with R: past Standerton, passing Greylingstad then right to R51 passing Balfour to join N3 passing Heidelberg turn left M2 West, turn into Rissik Street, into De Villiers, into Wanderers Street, Taxi Rank in Johannesburg. Return as per forward journey. TARIFFS: AS PER AGREEMENT</li> </ul>				
12.2	From Vr right into and retu	R618, pass Ngome Police Station then turn righ n.	ad, tur	A n left into R66, continue with the same Road, turn R66, proceed along R66into Nongoma Taxi Rank	
40.0		ourney: Same as Forward Journey.			
12.3	From Vr	<ul> <li>VRYHEID PLAZA TAXI RANK TO NEWCASTI yheid Taxi Rank into Church Street, into R33 turr right and joining Allen Street, proceed into New</li> </ul>	n right	at Blood River, pass utrcht, then turn left into R23 Taxi Rank and return.	
		ourney: Same as forward journey.			
12.4	From Pla with R66	<ul> <li>FROM VRYHEID PLAZA TAXI RANK TO MAI aza Taxi Rank into Church Street, into R34 conti , then turn right into Mahlabathini then proceed ourney: Same as forward journey.</li> </ul>	nue w	ith the same Road turn left into R66 and continue	
12.5		- FROM VRYHEID PLAZA TO EMPANGENI			
	From Vr with the	heid Plaza Taxi Rank in Vryheid into Stretch C		nt, turn left into East Street into R34 and continue e the same Road and turn right into Empangeni	
	Return J	ourney: Same as forward journey.			
12.6					
		ourney: Same as Forward journey			
12.7	From Vr	<ul> <li>FROM VRYHEID PLAZA TO PONGOLA yheid Plaza Taxi Rank into Stretch Crescent, tur along R69 then turn left in N2 and proceed until</li> </ul>			
	Return J	Return Journey: Same as Forward.			

	<b>transport</b> Department:         Transport         Province of KwaZulu-Natal	GAZETTE LGKZNG14-2017-JUL REGION: ALL		
12.8	Route 2 - FROM VRYHEID PLAZA TO PAULPIETTERSBURG From Vryheid Plaza Taxi Rank into Stretch Crescent Road, turn left into R69, turn le same road and turn right into Paulpiettersburg Taxi Rank and return. From Vryheid Plaza Taxi Rank, into Church Street, turn right into Emmet Street, join road and turn right into Paulpiettersburg Taxi Rank and return. Return Journey: Same as Forward Journey.			
12.9	Route 1 - FROM VRYHEID PLAZA TAXI RANK TO DUNDEE From Vryheid Plaza Taxi Rank, turn right into Church Street, continue along Church Street, join R34 becoming R33, into and along R33, turn right into Dundee Taxi Rank and return. Return Journey: Same as Forward Journey.			
12.10	<ul> <li>Route 0</li> <li>CONDITIONS:</li> <li>1. Passengers may be picked up and / or set down only at designated Taxi Rank or Bus Stops.</li> <li>2.On the In Bound Trip Durban, no passengers may be picked up en route from leav Durban Station Taxi Rank.</li> <li>3.On the return trip to Vryheid, no passengers may be set down until reaching Vryhet 4.Entry or Ranking on private property is not permitted without written permission of must be supplied to the board.</li> <li>5.Without having entered into an agreement with other operator on a common route, 88 (2)(B) of Act 22 of 2000, the picking up or setting down of passengers on such ro such agreement must be supplied to the Board.</li> <li>6. Rank Permits are required for all Ranks, in particular for: Durban, Johannesburg, Pongola.</li> <li>7.Picking up or setting down of passengers only permitted at Ranks and Authorised 8. Charter Service to be allocated only to INDEFINITE OPERATING LICENCES.</li> </ul>	ing Vryheid, until reaching the id. the landlord, a copy of which as contemplated by Section ute is not permitted. A copy of Empangeni, Newcastle and		

			<b>transport</b> Department: Transport Province of KwaZulu-Natal		GAZETTE LGKZNG14-2017-JUL REGION: ALL
1)	Ар	plication N	lumber: APP0090281	2)	Gazette Number: LGKZNG14-2017-JUL
3)	ID	NO. 74082	P GUMEDE 55298083 MIDLLOVO TAXI ASSOCIATION	4)	Applicant Address: EKUKHANYA NO. 1 ISIPINGO KWA ZULU NATAL
					4033
5)			nce Holder: NOT APPLICABLE APPLICABLE	6)	Existing Licence Holder Address: NOT APPLICABLE
7)	Ту	pe of appli	cation: NEW OPERATING LICENCE	8)	Operating Licence Number: LKNKZN0128361
9)	Ve	hicle Type	: MINIBUS	10)	1 X 15 (SEATED) + 0 (STANDING)
11)	Re	gion: NING	GIZMU 1		
12.1		APPROVE MID ILLOV 1. NHLAZU The startin hand side road pass right hand Mission on School and road D733 another T pass Esm Police Stat on your left is R624 (R your left ar your right I right at the D2174 whi we pass U which turn which is go and pass F pass Malu and Railwa	D ROUTES /O TAXI ASSOCIATION JKA TO ISIPINGO : g point at Kwamakhonto Supermarket on the F pass Mbuthisweni Clinic on the right hand side Ngubane Store return back to D1035 continue side straight to L818 turn right and turn on the the hand side until you reach the road D1034 d return back to D1035 straight to T – junction straight to T- junction again. Go straight until y – junction on the left there is road going to Ros ont Road on the right hand side pass the Calte tion opposite there is a Spar Supermarket pass t Eston Road pass D148 which is going straigh 56)take right which is R624 you will you will fir hand side go down with Tangsburg Road you v ring and join Kingsburg Road and continue ar ch is at your right and pass L633 at your right mbumbulu Police Station pass Sibusiswe High s at your right and pass D994 which is at your Folweni Location and pass Ensimbini Location	e contine a until y ring b on the turn of you m sebant ex Gar s the r nt with nd Tan you a will find take and en Scho right. ' 3 and which ft and	e left turn on this road straight to Nkumane High in the left road going to Richmond turn right take the eet D2169 and turn back to the T- junction to c and Richmond take right straight to Mid – Illovo age on the right on your left there is Mid – Illovo iver (Msunduzi River) going straight there is a road Eston Road until you reach Richmond Road which burg Road which is R603 and D175 which is on re going with Kingsburg Road and pass Ezimwini at d D545 which is going to Emakholweni and turn e D2174 and pass Epitila H.P. School and pass neter we take new loads at Umbumbulu Court and ool and pass P740 at your right and pass D983 We leave Kingsburgh R603 and take left M35 pass Efolweni Police Station which is at your left is at your right and cross the River Izimkokodo and enter left M35 Old Main Road and pass BP Garage



12.2

transport

2. KWAMKHONTO TO ISIPINGO:

Transport Province of KwaZulu-Natal GAZETTE LGKZNG14-2017-JUL REGION: ALL

Starting point at Kwamkhonto Supermarket and turn right to Umkhomazi Road which is L674 and turn right to L675 which is going to Ematsholwane High School turn back to the road L674 continue and pass Yise High School in that road continue until you reach Ematsholwane and pass Kwampofana High Primary until you reach D1066 turn with it on the ring back and join the road D1143 turn left and reach the Road D158 pass it and cross Ullovu River going straight and continue you will find Jabula Supermarket on your left turn left before you reach the T- junction take Eston Road and pass Mid Illovo where we meet. Pass Estmont Road on the right hand side pass Caltex Garage on the right on your left there is Mid Illovo Police Station opposite Police Station there is a Spar Supermarket pass the river (Msunduzi River) going straight there is road on your let Eston Road pass D148 which is going straight with Eston Road until you reach Richmond Road which is R624 (R56) take right which is R624 you will find Tangburgh Road which is R603 and pass D175 which is on your left and pass Guntree Store which is on your right if you are going with Kingsburg Road and pass Ezimwini at your right side go down with Tangsburg Road you will find D545 which is going to Emakholweni and turn at the ring and join Kingsburg Road and continue and take D2174 and pass Epitila H.P.School and pass D2174 which is at yourn right and pass L633 at your right and enter we take new loads at Umbumbulu Court and we pass Umbumbulu Police Station pass Sibusisiwe High School and pass P740 at your right and pass D983 which turns at your right and pass D994 which is at your right. We leave Kingsburg R603 and take left M35 which I going to Isipingo and pass Efolweni Police Station which is at your left and pass Folweni Location and pass Ensimbini Location which is at your right and cross the river Izimbokodo and pass Malukazi and pass Shell Garage which is at your left and enter left M35 Old Main Road M35 and pass BP Garage and Railway Station in Jadwart Street and enter left in Alexandra Avenue enter with left where you will find an approved taxi rank and return.

## 12.3 3. MPEKULA TO ISIPINGO:

From Mpekula turn on the right hand side to Mangwaneni and we turn back join the road D1143 which is going to Ngilanyoni and return and pass Umbo Clinic on your left hand side and Ngilanyoni H.P. School and con tinue you will find Emangwaneni and Empekula and return with D1143 until you reach D1065 enter with D1065 it comes to Emahlavini and turn at the KwamaKhonela Store and return and join D1143 cross Illovu and turn at L64 on your right which is going to Isigodi where you reach an approved taxi rank and return back again and join D1143 until we reach the road D158 on the left hand side and turn with it which leads to KwaPhuthaza and cross Illovu River again until you reach L674 at KwaMkonto Supermarket return back to D1143 join it up to KwaJabula Supermarket and take left straight to Mid - Illovo pass Esmont Road on the right hand suide pass Caltex Garage on the right on your left there is Mid - Illovo Police Station opposite Police Station there is Spar Supermarket pass the River (Msunduzi River) going straight with Eston Road pass D148 which is Going straight with Eston Road until you reach Richmond Road which is R624 (R56) take right which is R624 you will find Tangburg which is R603 and pass D175 which is on your left and pass Guntree Store which is on your right if you are going with Kingsburg Road and pass Ezimwini at your right hand side go down with Tangsburg you will find D545 which is going to Emakholweni and turn at the ring and join Kingsburg Road and continue and take D2174 and pass Epitila H.P School and pass D2174 which is at your right and pass L633 at your right and enter we take new loads at Umbumbulu Court and we pass Umbumbulu Police Station pass Sibusisiwe High School and pass P740 at your right and pass D983 which turns at your right and pass D994 which is at your right b. We leave Kingsburg R603 and take M35 which is going to Isipingo and return to Umbumbulu R603 and pass Efolweni Police Station which is at your left and pass Folweni Location and pass Ensimbini Location which is at your right and cross the River Izimbokodo and pass Malukazi and pass Shell Garage which is at your left and enter left M35/ Old Main Road and pass BP Garage and Railway Station in Jadwart Street and Enter in Alexandra Avene enter with left where you will find an approved taxi and return.



12.4

# transport

4. KWADWENGU TO ISIPINGO:

Department: Transport **Province of KwaZulu-Natal** 



Starting point at Kwadwengu pass Dwengu High School on your right hand side continue and pass Mid - Illovo Primary on your left continue to Myaluza Store on your right you will find a T -junction from Ismont then turn left to KwaJabula Store to another T- junction there is Rosebank and Richmond and Eston then turn right to Eston Road pass Caltex Garage on your right you will find Mid – Illovo Police Station opposite opposite Police Station there is a Spar Supermarket pass the river (Msunduzi River) going straight there is a road on your left Eston Road pass D148 which is going straight with Eston Road until you reach Richmond Road which is R624 (R56) take right which is R624 you will find Tangsburg Road wgich is R603 and pass D175 which is on your left and pass Guntree Store which is on your right if you are going with Kingsburg Road and pass Ezimwini at your right hand side go down with Tangsburg you will find D545 which is going to Emakholweni and turn at the ring and join Kingsburg Road and continue and take D2174 and pass Epitila H.P School and pass D2174 which is at your right and pass L633 at your right and enter we take new loads at Umbumbulu Court and we pass Umbumbulu Police Station pass Sibusisiwe High School and pass P740 at your right and pass D983 which turn s at your right and pass at your right and pass D983 which turns at your right and pass D994 which is at your right. We leave Kingsburg R603 and take M35 which is going to Isipingo and return to Umbumbulu R603 and pass Efolweni Police Station Which is at your left pass Folweni Location and pass Ensimbini Location which is at your right and cross the river Izimbokodo and pass Malikazi and pass Shell Garage which is at your left and enter M35 which leads to Isipingo Rail Old Mian Road and pass Kwamakutha Road M35 and pass BP Garage and Railway Station in Jadwart Street and enter in Alexandra Street enter with left where you will find an approved taxi rank and return.

### 12.5 5. FROM KWAMKHONTO ISIPINGO :

From Kwamkhonto Supermarket go down and pass Funundu on the right pass Illovu River or Cross Illovu River continue to join D1143 turn left Jabula Store on the left where you will find an approved Taxi Rank pass Esmont Road on the right hand side pass the Caltex Garage on the right on your left there is Mid – Illovo Police Station opposite the Police Station there is a Spar Supermarket pass the river (Msunduzi River) going straight there is a road on your left Eston Road pass D148 which is going straight with Eston Road until you reach Richmond Road which is R624 (R56) take right which is R624 you will find Tangsburg Road which is R603 and pass D175 which is on your left and pass Gumtree Store which is on your right if you are going with Kingsburg Road and pass Ezimwini at your right hand side go down with Tangsburg you will find D545 which is going to Emakholweni and turn at the ring and join Kingsburg Road and continue and take D2174 and pass L633 at your rioght and enter we take new loads at Umbumbulu Court and we pass Umbumbulu Police Station pass Sibusisiwe High School and pass D994 which is at your right. We leavwe Kingsburgh R603 and take M35 which is going to Isipingo and return to Umbumbulu R603 and pass Efolweeni Police Station which is at your left and pass Folweni Location and pass Esimbini Location which is at your right and cross the river Izimbokodo and pass Malukazi and pass Shell Garage which is at your left and enter M35 which leads to Isipingo Rail Old Main Road and pass Kwamakhutha Road M35 and pass BP Garage and Railway Station in Jadwart Street and enter Alexandra Street enter left where you will find an approved taxi rank and return .

### **12.6** 6. ISMONT TO ISIPINGO:

Approved taxi rank from Ismont to Isipingo and return on the road D410 find Ngcongo Store on the right Ondini Primary School on your left Ismont High on the right continue to KwaJabula on the left you to Myaluze Store on your right you will find a T – junction from Ismont then turn left into KwaJabula Store to another T – junction there is Rosebank and Richmond and Eston then turn right to Eston Road pass Caltex Garage on your right you will find Mid – Illovo Police Station opposite Police Station there is a Spar Supermarket pass the river (Msunduzi River) going straight there is a road on your left Eston Road pass D148 which is going straight with Eston Road until you reach Richmond Road which is R624 (R56) take right which is R624 (R56) take right which is R624 you will find Tangburg Road which is R603 and pass D175 which is on your left and pass Guntree Store which is on you right if you going with Kingsburg Road and pass Ezimwini at your right hand side go down with Tangsburg Road you will find D545 which is going to Emakholweni and turn at the ring and join Kingsburg Road and continue and take D2174 and pass Epitila H.P School and pass D2174 which is at your right and pass L633 at your right and enter we take new loas at Umbumbulu Court and we pass Umbumbulu Police Station pass Sibusisiwe High School and pass P740 at your right and pass D983 which turn s at your right and pass D994 which is at your right. We leave Kingsburgh R603 and take M35 which is going to Isipingo and return to Ubumbulu R603and pass Efolweni Police Station which is at your left and pass Folweni Location and pass Ensimbini Location which is at your right and cross the river Izimbokodo and pass Malukazi and pass Shell Garage which is at your left and enter M35 which leads to Isipingo Rail Old Main Road and pass Kwamakhuta Road M35 and pass BP Garage and Railway Station in Jadwart Street and enter in Alexandre Street enter with left where you will find an approved taxi rank and return back.

		<b>transport</b> Department: Transport <b>Province of KwaZulu-Natal</b>		GAZETTE LGKZNG14-2017-JUL REGION: ALL	
1)	Application	Number: APP0090291	2)	Gazette Number: LGKZNG14-2017-JUL	
3)	ID NO. 5912	: OSIZWENI UTRECHT B.TAXI	4)	Applicant Address: PO BOX 51695 OSIZWENI KWA-ZULU NATAL 2940	
5)		ence Holder: NOT APPLICABLE APPLICABLE	6)	Existing Licence Holder Address: NOT APPLICABLE	
7)	Type of app	lication: NEW OPERATING LICENCE	8)	Operating Licence Number: LKNKZN0120782	
9)	Vehicle Type	e: MINIBUS TAXI	10)	1 X 9-16 (SEATED) + 0 (STANDING)	
11)	Region: AMAJUBA				
12.1	2.1 Route 7 From Khizani Taxi Rank in Osizweni OSIZ5 Street, turn right into AO75 Street, turn right into OSIZ3 Street, turn left OSIZ1 Street, turn left into MR483, turn right into Albert Wessels Street, turn right into Hardwick Street, left into Harding Street, right into Allen Street, turn left into Kirkland Street, into Voortrekker Street, right to Terminus Street Taxi Rank Newcastle and return				
12.2	Route 24 From Osizweni Taxi Rank, right into MR483, left R34, right to Utrecht Taxi Rank and return				
12.3	3 Route 23 From Osizweni Township all units to Madadeni Township all Sections and return				

			<b>transport</b> Department: Transport Province of KwaZulu-Natal			GAZETTE LGKZNG14-2017-JUL REGION: ALL
1)	Арр	lication N	lumber: APP0090298	2)	Gazette Number: LGk	ZNG14-2017-JUL
3)	ID N Ass		40282083 MONDLO & DISTRICT TAXI OWNERS	4)	Applicant Address: BOX 19 EMONDLO	
	,				3105	
5)	Exis ID N	sting Lice IO. 47111	nce Holder: M ZWANE 55187089	6)	Existing Licence Hold 208/212 JEPPE & VON VON WEILIG JOHANNESBURG KWA-ZULU NATAL 2001	
7)	Тур	e of appli	cation: DECEASED TRANSFER	8)	Operating Licence Nu	umber: LKNKZN0112252
9)	Veh	icle Type	: NOT AVAILABLE	10)	1 X 15 (SEATED) + 0 (	(STANDING)
11)	Reg	jion: ZULl	JLAND			
12.1	.1 ROUTE 2. MONDLO TO DURBAN Starting point: Mondlo Taxi Rank, right to 3rd Avenue, picking up from all wards, joining P463, turn right to R34, pass Gluckstadt to Melmoth, joining R68 to Ndundulu to Nkwalini to Eshowe, to Gingindlovu, right to Dokodweni to N2, Mandini to Ultra City stop for refreshments, start back to N2, pass Stanger, left to Ballito, right to M4, pass Umhlanga Rocks, right to Argyle, left to Umngeni Road, offload passengers at Durban Station, proceed and turn right to Berea Road to N3, right Old Main Road to Hill Street Pinetown Taxi Rank,and back to eMondlo Taxi Rank, the same route				dlovu, right to Dokodweni to Ballito, right to M4, pass Station, proceed and turn	
12.2	ROUTE 3. MONDLO TO DUNDEE Starting Point: Mondlo Taxi Rank, left to 3rd Avenue to Gobinsimbbi, picking up passengers, joining P411 Road pass Police Station to Grace, right turn to P54 to Blood River, turn left to R33 to Kingsley, Tayside, proceed with R33 / R68 to Dundee Taxi Rank and back the same route with passengers					
12.3	N 5 1 1 1 1 1 1 1	ROUTE 4. MONDLO TO VRYHEID Starting Point: Mondlo Taxi Rank, turn right to 3rd Avenue, proceed to P463, pick up passengers on all wards, turn left to R34, turn right to Crescent Street, pass Mpofini Secondary School, pass Vryheid Station, proceed to Church Street, delivering passengers to Masons Street, East Street, High Street, President Street, Landros Street Deputasie Street, West Street, Emnet Street, Park Street, Edward Street, back to Church Street and Cross Utrecht Street, turn right to Shoprite Taxi Rank, second route entering Vryheid, from R34, pass Lake Side, proceeded to East Cross South Street, Uitlander, Heren, Afrikaner, Boren, Market Street, Utrecht to Vryheid Hospital and prison, back to East Street, turn right to Hlobane Street, Small Street, Landros Street, left to Utrecht Street, right Shoprite Taxi Rank, back to Mondlo along the same routes				
12.4	N S F A	Starting Po P411, right	TO NEWCASTLE bint: Mondlo Taxi Rank, left to 3rd Avenue, righ t to P54, pass Blood River Store, cross R33 to et at the last robot, turn left and right to Newcas	R34, t	urn left to R37, pass Nir	ne Mile, left to N11, turn to
12.5		Starting Po	TO NQUTU bint: Mondlo Taxi Rank, left to 3rd Avenue to G s Ntababomvu, turn left to P54, proceed to Nqu			

	<b>transport</b> Department:         Transport         Province of KwaZulu-Natal	GAZETTE LGKZNG14-2017-JUL REGION: ALL
12.6	ROUTE 7. MONDLO TO NCOME PRISON From Mondlo Taxi Rank, pick up passengers, turn right to 3rd Avenue, righ Police Station to P258, right P54, right to D1311, off load and load passeng off load and load passengers, right to R34, join Church Street, left to Landr off load passengers and load passengers, return to Mondlo Taxi Rank, the	gers, back to P54 to Blood River Store, ros Street, right to Shoprite Taxi Rank,
12.7	ROUTE 8. MVUZINI TO VRYHEID From Mvuzini Taxi Rank, turn left to unnamed dirt road, pass Emadresini, p proceed to 3rd Avenue to P463, picking up passengers on all Mondlo Ward pass Mpofini Secondary School, pass Vryheid Station, proceed to Church Shoprite Taxi Rank, back to Mvuzini Taxi Rank the same routes	ds, left to R34, right to Crescent Street,
12.8	ROUTE 9. MONDLO TO MHLONGO FARM From Mondlo Taxi Rank, pick up passengers, turn right to 3rd Avenue, left D1360, left to D238, continue to Mhlongo Farm Taxi Rank, off load and loa the same routes	
12.9	ROUTE 10. MONDLO TO BLOODRIVER From Mondlo Taxi Rank, pick up passengers, turn right to 3rd Avenue, turr Station to P258, pass Grace, right P54, left to Blood River Taxi Rank, off lo to Mondlo Taxi Rank the same route	n left to Gobinsimbi Street, pass Police bad and pick up passengers, return back
12.10	ROUTE 11. MONDLO TO MVUNYANE From Mondlo Taxi Rank, load passengers, right to 3rd Avenue, turn left to P199, left to D1303, turn right to D1309, left A3470 to Mvunyane, off load a Taxi Rank, the same routes	
12.11	Route 00 CHARTER SERVICE FROM MONDLO TAXI RANK TO POINT WITHIN THE PROVINCE OF KZ SETTING DOWN OF PASSENGERS EN ROUTE.	ZN ONLY. NO PICKING UP OR

			<b>transport</b> Department: Transport Province of KwaZulu-Natal			GAZETTE LGKZNG14-2017-JUL REGION: ALL
1)	Ар	plication N	Number: APP0090301	2)	Gazette Number: LG	KZNG14-2017-JUL
3)	ID As	plicant: K. NO. 62020 sociation: SOCIATIO	75769089 OSIZWENI UTRECHT B.TAXI	4)	Applicant Address: P O BOX 77162 OSIZWENI 2940	
5)			nce Holder: NOT APPLICABLE APPLICABLE	6)	Existing Licence Hol NOT APPLICABLE	der Address:
7)	Ту	pe of appli	cation: NEW OPERATING LICENCE	8)	Operating Licence N LGKZN0103000216	umber:
9)	Ve	hicle Type	: MINIBUS	10)	1 X 13 (SEATED) + 0	(STANDING)
11)	Re	gion: AMA	JUBA			
12.1		INTO OB2 MR483, LE	IZWENI POST OFFICE ALONG OSIZ3 STRE STREET, TURN LEFT INTO OSIZ1 STREET EFT INTO N11, TURN RIGHT INTO ALLEN S EKKER STREET TO TERMINUS STREET TA	, TÚR [REE]	N LEFT INTO OSIZ1 S <sup>-</sup> Γ, LEFT INTO KIRKLAN	TREET, TURN LEFT INTO ID STREET, RIGHT INTO
12.2	2	FROM OS	IZWENI TOWNSHIP ALL UNITS TO MADADE	ΕΝΙ ΤΟ	WNSHIP ALL SECTIO	NS AND RETURN.
12.3	;	OSIZ1, TU HARDWIC	KHANYA TAXI RANK IN OSIZWENI ALONG IRN LEFT INTO MR483, TURN RIGHT INTO / K STREET, LEFT INTO HARDING STREET, RIGHT INTO VOORTREKKER STREET TO T	ALBEF RIGH	RT WESSELS STREET	, TURN RIGHT INTO T, LEFT INTO KIRKLAND
12.4	+	TURN RIG RIGHT IN ALBERT V STREET,	KHANYA TAXI RANK IN OSIZWENI ALONG GHT INTO OA1 STREET, TURN LEFT OSIZ3 TO OB2 STREET, TURN LEFT INTO OSIZ1 S VESSELS STREET, TURN RIGHT INTO HAR RIGHT INTO ALLEN STREET, LEFT INTO KII TO TERMINUS STREET TAXI RANK NEWCA	STREE TREE DWIC RKLAI	ET, TURN RIGHT INTC T, TURN LEFT INTO M K STREET, TURN LEF ND STREET, RIGHT IN	OB77 STREET, TURN IR483, TURN RIGHT INTO T INTO HARDING
12.5	;	NEWCAS <sup>-</sup>	TLE TO DURBAN			
		THEN TUP	WCASTLE TAXI RANK TURN LEFT INTO KIR RNS RIGHT INTO N11 THEN TURNS LEFT IN RNS LEFT INTO ALBERT STREET THEN TU D RETURN.	N OTI	3 THEN TURNS LEFT	INTO ALICE STREET
12.6	;	NEWCAS	TLE TO NQUTHU			
		THEN TUP	WCASTLE TAXI RANK TURN LEFT INTO KIR RNS LEFT INTO N11 THEN TURNS RIGHT IN ROAD TO NQUTHU TAXI RANK AND RETUR	ITO M		
12.7	'	NEWCAS	TLE TO EMPANGENI			
		STREET 1	WCASTLE TAXI RANK TURNS LEFT INTO K THEN TURNS LEFT INTO N11 THEN TURNS THE TAXI RANK IN EMANGENI AND RETUR	RIGH		

			<b>transport</b> Department: Transport Province of KwaZulu-Natal		GAZETTE LGKZNG14-2017-JUL REGION: ALL	
1)	Ар	plication N	lumber: APP0090302	2)	Gazette Number: LGKZNG14-2017-JUL	
3)	ID As	plicant: TE NO. 48070 sociation: SOCIATIO	40282083 MONDLO & DISTRICT TAXI OWNERS	4)	Applicant Address: BOX 16 MONDLO	
	/ 10	000000000			3105	
5)		isting Lice NO. 47111	nce Holder: M ZWANE 55187089	6)	Existing Licence Holder Address: P.O BOX 19 EMONDLO 3105	
7)	Ту	pe of appli	cation: DECEASED TRANSFER	8)	Operating Licence Number: LGKZN0803000377	
9)	Ve	hicle Type	: MINIBUS	10)	1 X 15 (SEATED) + 0 (STANDING)	
11)	Re	gion: ZULU	JLAND			
12.1		JOINING F	NDLO TAXI RANK, LEFT TO 3RD AVENUE P411 ROAD, PASS POLICE STATION TO GR R33 TO KINGSLEY, TAYSIDE, PROCEED WI E ROUTE WITH PASSENGERS.	RACE,	OBINSIMBBI, PICKING UP PASSENGERS, RIGHT TURN TO P54 TO BLOOD RIVER, TURN 33 / R68 TO DUNDEE TAXI RANK AND BACK	
12.2		MONDLO	TO DURBAN.			
		JOINING F NKWALIN STOP FOF PASS UM DURBAN HILL STRE	I TO ESHOWE, TO GINGINDLOVU, RIGHT T R REFRESHMENTS, START BACK TO N2, P HLANGA ROCKS, RIGHT TO ARGYLE, LEFT STATION, PROCEED AND TURN RIGHT TO EET PINETOWN TAXI RANK, AND BACK TO	TADT O DOI ASS S TO U BERE	TO MELMOTH, JOINING R68 TO NDUNDULU TO KODWENI TO N2, MANDINI TO ULTRA CITY STANGER, LEFT TO BALLITO, RIGHT TO M4, JMNGENI ROAD, OFFLOAD PASSENGERS AT EA ROAD TO N3, RIGHT OLD MAIN ROAD TO	)
12.3		MONDLO	TO NEWCASTLE			
		PROCEEL R37, PAS	) TO P411, RIGHT TO P54, PASS BLOOD RI	VER S N STR	GOBINSIMBI STREET, PASS POLICE STATION, STORE, CROSS R33 TO R34, TURN LEFT TO REET AT THE LAST ROBOT, TURN LEFT AND ASSENGERS THE SAME ROUTE.	
12.4		MONDLO	TO NCOME PRISON			
		GOBINSIN LOAD ANI PASSENG SHOPRITI	D LOAD PASSENGERS, BACK TO P54 TO B ERS, RIGHT TO R34, JOIN CHURCH STREI	ION TO LOOD ET, LE	O P258, RIGHT P54, RIGHT TO D1311, OFF D RIVER STORE, OFF LOAD AND LOAD	
12.5		MVUZINI <sup>-</sup>	TO VRYHEID			
		MCHINSW MONDLO PASS VR	WARDS, LEFT TO R34, RIGHT TO CRESCE	NUE T NT ST TREET	TO P463, PICKING UP PASSENGERS ON ALL TREET, PASS MPOFINI SECONDARY SCHOOL, T, RIGHT TO LANDROS STREET, RIGHT TO	
12.6		MONDLO	TO MHLONGO FARM			
		GOBINSIN	NDLO TAXI RANK, PICK UP PASSENGERS IBI STREET, JOIN P258, LEFT D1360, LEFT F LOAD AND LOAD PASSENGERS, RETUR	TO D2	238, CONTINUE TO MHLONGO FARM TAXI	
12.7		MONDLO	TO MVUNYANE			
		STREET,		TURN	TO 3RD AVENUE, TURN LEFT TO GOBINSIMBI N RIGHT TO D1309, LEFT A3470 TO MVUNYANE LO TAXI RANK VIA THE SAME ROUTES.	,

	<b>transport</b> Department:         Transport         Province of KwaZulu-Natal	<b>GAZETTE</b> LGKZNG14-2017-JUL REGION: ALL
12.8	6. MONDLO TO NQUTU.	
	STARTING POINT: MONDLO TAXI RANK, LEFT TO 3RD AVENUE TO GOBIN PASS KWAMANYATHI BOTTLE STORE, PASS NTABABOMVU, TURN LEFT TURN LEFT TO TAXI RANK, RETURN BACK WITH PASSENGERS THE SAM	TO P54, PROCEED TO NOUTU,
12.9	10. MONDLO TO BLOODRIVER.	
	FROM MONDLO TAXI RANK, PICK UP PASSENGERS, TURN RIGHT INTO 3 GOBINSIMBI STREET, PASS POLICE STATION INTO P258, PASS GRACE, I RIVER TAXI RANK, OFF LOAD AND PICK UP PASSENGERS, RETURN BAC ALONG THE SAME ROUTE	RIGHT P54, LEFT INTO BLOOD

K			transport		CAZET	те
Ż			Department:		GAZET LGKZNG14-201	
2	ALL SULLY	RE SUIT	Transport Province of KwaZulu-Natal		REGION: ALL	7-30L
1)	٨п		Number: APP0090306	2)	Gazette Number: LGKZNG14-2017-JU	11
1) 3)	-	-	BUTHELEZI	2) 4)	Applicant Address:	JL
	ID As	NO. 58112	30381084 MONDLO & DISTRICT TAXI OWNERS	.,	P.O BOX 176 EMONDLO 3105	
5)		isting Lice NO. 54091	nce Holder: TS ZIKODE 10448089	6)	Existing Licence Holder Address: PO BOX 2225 EMONDLO KWAZULU-NATAL 3105	
7)	Ту	pe of appli	cation: NORMAL TRANSFER	8)	<b>Operating Licence Number:</b> LGKZN0803000687	
9)			: MINIBUS	10)	1 X 16 (SEATED) + 0 (STANDING)	
11)		gion: ZUL				
12.1		JOINING F	DNDLO TAXI RANK, LEFT TO 3RD AVENUE P411 ROAD, PASS POLICE STATION TO GR R33 TO KINGSLEY, TAYSIDE, PROCEED WI E ROUTE WITH PASSENGERS.	ACE,	RIGHT TURN TO P54 TO BLOOD RIVE	R, TURN
12.2		MONDLO	TO DURBAN.			
		JOINING F NKWALIN STOP FOI PASS UM DURBAN	G POINT: MONDLO TAXI RANK, RIGHT TO 3 P463, TURN RIGHT TO R34, PASS GLUCKS I TO ESHOWE, TO GINGINDLOVU, RIGHT T R REFRESHMENTS, START BACK TO N2, P. HLANGA ROCKS, RIGHT TO ARGYLE, LEFT STATION, PROCEED AND TURN RIGHT TO EET PINETOWN TAXI RANK, AND BACK TO	TADT O DOI ASS S TO U BERE	TO MELMOTH, JOINING R68 TO NDUN KODWENI TO N2, MANDINI TO ULTRA STANGER, LEFT TO BALLITO, RIGHT T MNGENI ROAD, OFFLOAD PASSENGI A ROAD TO N3, RIGHT OLD MAIN RO	NDULU TO CITY O M4, ERS AT AD TO
12.3		MONDLO	TO VRYHEID			
		PASSENG MPOFINI STREET, TO CHUR ROUTE E STREET, HOSPITAI LANDROS ALONG TI	G POINT: MONDLO TAXI RANK, TURN RIGH GERS ON ALL WARDS, TURN LEFT TO R34, SECONDARY SCHOOL, PASS VRYHEID ST JERS TO MASONS STREET, EAST STREET, DEPUTASIE STREET, WEST STREET, EMNI CH STREET AND CROSS UTRECHT STREE NTERING VRYHEID, FROM R34, PASS LAKE UITLANDER, HEREN, AFRIKANER, BOREN, AND PRISON, BACK TO EAST STREET, TU S STREET, LEFT TO UTRECHT STREET, RIG HE SAME ROUTE.	TURN ATION HIGH ET ST T, TUI SIDE MARK JRN R	I RIGHT TO CRESCENT STREET, PAS PROCEED TO CHURCH STREET, DE STREET, PRESIDENT STREET, LAND REET, PARK STREET, EDWARD STRE RN RIGHT TO SHOPRITE TAXI RANK, PROCEEDED TO EAST CROSS SOU ET STREET, UTRECHT TO VRYHEID IGHT TO HLOBANE STREET, SMALL S	S ELIVERING DROS EET, BACK SECOND JTH STREET,
12.4		MONDLO	TO NEWCASTLE			
		PROCEEL R37, PAS RIGHT TC	TAXI RANK, LEFT TO 3RD AVENUE, RIGHT D TO P411, RIGHT TO P54, PASS BLOOD RI S NINE MILE, LEFT TO N11, TURN TO ALLEI D NEWCASTLE TAXI RANK AND RETURN WI	VER S N STR	TORE, CROSS R33 TO R34, TURN LE EET AT THE LAST ROBOT, TURN LEF	FT TO
12.5		MONDLO	TO NCOME PRISON			
		GOBINSIN LOAD ANI PASSENG SHOPRITI	ONDLO TAXI RANK, PICK UP PASSENGERS, MBI STREET, PASS MONDLO POLICE STATI D LOAD PASSENGERS, BACK TO P54 TO BI GERS, RIGHT TO R34, JOIN CHURCH STREE E TAXI RANK, OFF LOAD PASSENGERS AN IE SAME ROUTE.	ON TO LOOD ET, LE	D P258, RIGHT P54, RIGHT TO D1311, RIVER STORE, OFF LOAD AND LOAD FT TO LANDROS STREET, RIGHT TO	)

	<b>transport</b> Department:         Transport         Province of KwaZulu-Natal	<b>GAZETTE</b> LGKZNG14-2017-JUL REGION: ALL
12.6	MVUZINI TO VRYHEID	
	FROM MVUZINI TAXI RANK, TURN LEFT TO UNNAMED DIRT ROAD, PAS MCHINSWAQNE CEMETRY, PROCEED TO 3RD AVENUE TO P463, PICKI MONDLO WARDS, LEFT TO R34, RIGHT TO CRESCENT STREET, PASS PASS VRYHEID STATION, PROCEED TO CHURCH STREET, RIGHT TO L SHOPRITE TAXI RANK, BACK TO MVUZINI TAXI RANK THE SAME ROUT	NG UP PASSENGERS ON ALL MPOFINI SECONDARY SCHOOL, ANDROS STREET, RIGHT TO
12.7	MONDLO TO MHLONGO FARM	
	FROM MONDLO TAXI RANK, PICK UP PASSENGERS, TURN RIGHT TO 3 GOBINSIMBI STREET, JOIN P258, LEFT D1360, LEFT TO D238, CONTINU RANK, OFF LOAD AND LOAD PASSENGERS, RETURN TO MONDLO THE	E TO MHLONGO FARM TAXI
12.8	MONDLO TO MVUNYANE	
	FROM MONDLO TAXI RANK, LOAD PASSENGERS, RIGHT TO 3RD AVEN STREET, JOIN P258, LEFT TO P199, LEFT TO D1303, TURN RIGHT TO D OFF LOAD AND LOAD PASSENGERS, RETURN TO MONDLO TAXI RANK	1309, LEFT A3470 TO MVUNYANE,
12.9	6. MONDLO TO NQUTU.	
	STARTING POINT: MONDLO TAXI RANK, LEFT TO 3RD AVENUE TO GOE PASS KWAMANYATHI BOTTLE STORE, PASS NTABABOMVU, TURN LEF TURN LEFT TO TAXI RANK, RETURN BACK WITH PASSENGERS THE SA	T TO P54, PROCEED TO NQUTU,
12.10	10. MONDLO TO BLOODRIVER.	
	FROM MONDLO TAXI RANK, PICK UP PASSENGERS, TURN RIGHT INTO GOBINSIMBI STREET, PASS POLICE STATION INTO P258, PASS GRACE RIVER TAXI RANK, OFF LOAD AND PICK UP PASSENGERS, RETURN BA ALONG THE SAME ROUTE	, RIGHT P54, LEFT INTO BLOOD

			transport				GAZETTE
2			Department:				LGKZNG14-2017-JUL
4	ALSO SUKU	E SUM	Transport Province of KwaZulu-Natal				REGION: ALL
1)	Ар	plication N	lumber: APP0090330		2)	Gazette Number: LG	KZNG14-2017-JUL
3)	Ъ	NO. 54092	D NGOBESE 50554084 M.N.R (UMLAZI WEST) TAXI A	SSOCIATION	4)	Applicant Address: J 511FUDU ROAD UMLAZI T/SHIP DURBAN KWA-ZULU NATAL 4066	
5)		isting Lice NO. 53061	nce Holder: SV NGOBESE 35534084		6)	Existing Licence Hol J 511 UMLAZI T/SHIF UMLAZI, DURBAN KWA-ZULU NATAL 4031	
7)	Ту	pe of appli	cation: DECEASED TRANSFE	R	8)	Operating Licence N LGKZN1203000150	umber:
9)	Ve	hicle Type	MINIBUS		10)	1 X 15 (SEATED) + 0	(STANDING)
11)							
12.1			E CORNER OF NGQWELE ROA TO ROAD NO.1103, LEFT INTO				
12.2		LEFT INTO ROAD NO	RNER OF NGQWELE ROAD A MANGOSUTHU HIGHWAY, R 1403, LEFT INTOPHILA NDWA TO EZINDONGENI.	IGHT INTO R	OAD I	NO.1204, LEFT INTO R	OAD NO.1203, INTO
12.3		ROAD, IN MAPHUTH MAPHITH	E CORNER OF NGQWELE ROA TO ROAD NO.1103, RIGHT INT IA ROAD, AND RETURN ALON A ROAD, AND RETURN ALONG A ROAD, RIGHT INTO ROAD NO GENI.	O MABHUDU G MAPHITHA G MAPHUTHA	ROAI ROAI ROAI	D, LEFT INTO MQANG/ D, LEFT INTO MQANG D, LEFT INTO MQANG	ALA ROAD, RIGHT INTO ALA ROAD, RIGHT INTO ALA ROAD, RIGHT INTO
12.4			PROVED TAXI RANK IN UMLA -NATAL ONLY. NO PICKING U				
12.5		INTO MAN	CORNER NGQWELE ROAD AN IGOSUTHU HIGHWAY, AND PF (EZINDONGENI).	D UKHOZI RO ROCEED TO (	DAD (l CORN	JMLAZI STATION), ALC ER OF ROAD 1202 AN	ONG UKHOZI ROAD, LEFT D MANGOSUTHU
12.6		ROAD, RIO	E CORNER OF NGQWELE RO/ GHT INTO MANGOSUTHU HIG ) ROAD NO.1103, RIGHT INTO	HWAY, LEFT	INTO	JOSIÀH DLAMINI ROA	D, INTO ROAD NO.1102,
12.7		RIGHT INT LEFT INTO RIGHT INT	E CORNER OF NGQWELE ROA TO MANGOSUTHU HIGHWAY, DROAD NO.108075 AND RETU TO MPEVU ROAD, RIGHT INTO JTHU HIGHWAY AND PROCEE	LEFT INTO JO RN, LEFT INT ROAD NO.10	OSIA⊢ O MP 002, L	I DLAMINI ROAD, RIGH EVU ROAD, LEFT INT(	HT INTO MPEVU ROAD, O SCQALABA AVENUE,
12.8		ROAD, LE	E CORNER OF NGQWELE RO/ FT INTO MANGOSUTHU HIGH D NO.1204 AND PROCEED TC	WAY, RIGHT	INTO		
12.9		LEFT INTO	RNER OF NGQWELE ROAD A MNAGOSUTHU HIGHWAY, L OMON MAHLANGU ROAD, LEI	EFT INTO RO	AD N	. 403, RIGHT INTŐ VE	

	transport         Department:         Transport         Province of KwaZulu-Natal	GAZETTE LGKZNG14-2017-JUL REGION: ALL
12.10	FROM ALL THE ROUTES (1-) ABOVE INTO MANGOSUTHU HIGHWAY THEN: (A) EMAWELENI	
	LEFT INTO ROAD NO. 2003 AND PROCEED TO EMALWENI AND RETURN TO U ANY OF THE ROUTES ABOVE.	JMLAZI STATION ALONG
	(B) UMSHIYENI HOSPITAL LEFT INTO ROAD LEADING TO EMSHIYENI HOSPITAL DROPPING OFF AND P	ICKING UP PASSENGERS
	AND RETURN TO UMLAZI STATION ALONG ANY OF THE ROUTES.	
	(C) EZIMBUZINI TAXI RANK: RIGHT INTO VENI YENI ROAD, INTO ROAD NO 12, INTO OLD SOUTH COAST F	
	STATION TO DROP OFF PASSENGERS AND RETURN ALONG OLD SOUTH CC 12 AND PROCEED TO EZIMBUZINI TAXI RANK.	DAST ROAD, INTO ROAD NO
	RETURN: FROM EZIMBUZINI TAXI RANK, INTO ROAD NO 12 INTO VENI YENI, MANGOSI	JTHU HIGHWAY AND
	PROCEED ALONG ANY ROUTES (1-9) ABOVE.	
12.11	UMLAZI TO PINETOWN.	
	11.1- VIA NEW GERMANY.	
	MANGOSUTHU HIGHWAY, N2 FREEWAY, N3 (WESTERN FREEWAY), M13, LEF RAMP RIGHT INTO STAPLETON ROAD, LEFT INTO OLD MAIN ROAD, RIGHT IN	ITO ESKIM ROAD, LEFT
	INTO SHEPSTONE ROAD, RIGHT INTO CROMPTON STREET, RIGHT INTO HIL TO TAXI RANK.	L STREET AND PROCEED
	11.2- OLD MAIN ROAD.	
	MANGOSUTHU HIGHWAY, N2 FREEWAY, N3 WESTERN FREEWAY, M13 LEFT RAMP RIGHT INTO STAPLETON ROAD, LEFT INTO OLD MAIN ROAD, LEFT INT	
	RIGHT INTO HILL STREET AND PROCEED TO TAXI RANK.	
	11.3- WESTMEAD.	
	MANGOSUTHU HIGHWAY, N2 FREEWAY, N3 WESTERN FREEWAY, RIGHT IN INTO WESTMEAD ROAD, RIGHT INTO ALBERT ROAD, LEFT INTO ALEXANDER	
	TRAFFORD ROAD, RIGHT INTO GILLITS ROAD, LEFT INTO RICHMOND ROAD, RIGHT INTO CROMPTON STREET, RIGHT INTO HILL STREET AND PROCEED	INTO OLD MAIN ROAD,

		<b>transport</b> Department: Transport Province of KwaZulu-Natal	GAZETTE LGKZNG14-2017-JUL REGION: ALL
12.12	DALTON	TAXI RANK	
	INTO EDV	(SOUTHERN FREEWAY), LEFT EDWIN SWALES OFF-RAMP, RIGHT IN VIN SWALES VC DRIVE, INTO UMBILO ROAD, GALE STREET, MOORE I ROAD / WILLIAMS ROAD TO DALTON TAXI RANK.	
		TIVELY SOUTH COAST ROAD, WESLEY ROAD, MAYDON ROAD, LEFT LIAMS ROAD / SYDNEY ROAD, INTO DALTON TAXI RANK.	INTO MOORE ROAD,
	PÉNDLEB	WOOD: WOOD VIA MONTCLAIR - MANGOSUTHU HIGHWAY, LEFT OLD SOUTH URY ROAD, RIGHT INTO LEISCESTER ROAD, LEFT INTOP KENYON H NTCLAIR ROAD, RIGHT INTO WOOD ROAD, INTO ROLAND CHAPMAN I ROAD, RIGHT INTO SOUTH COAST ROAD, MANGOSUTHU HIGHWAY U	OWDEN ROAD, RIGHT DRIVE, RIGHT INTO
		WOOD UTHU HIGHWAY, OLD SOUTH COAST ROAD, SOUTH COAST ROAD, R JRN ALONG SOUTH COAST ROAD, RIGHT INTO MANGOSUTHU HIGH\	
		TION : NO PICKING UP OF PASSENGERS WITHIN THE MONTCLAIR AR URY ROAD UNTIL REACHING SOUTH COAST ROAD.	E FROM ENTERING
	(VII) BLUF	F	
	ROAD RIG RIGHT IN ROAD LEI COAST R	NGOSUTHU HIGHWAY, M4 (SOUTHERN FREEWAY), HIMALAYAS OFF GHT INTO DURANTA ROAD LEFT INTO TARA ROAD INTO GRAYS INN F TO TARA ROAD, INTO RICHARDSON ROAD INTO WESELEY ROAD LEF FT INTO BLUFF ROAD (M16) AND PROCEED TO SOUTH COAST ROAD OAD RIGHT INTO MANGOSUTHU HIGHWAY AND PROCEED TO START D ROUTE IN REVERSE.	ROAD AND PROCEED T INTO LIGHTHOUSE LEFT INTO SOUTH
		NS: NO PICKING UP OF PASSENGERS ALONG THE ROUTE OTHER T	HAT THOSE DESTINATED

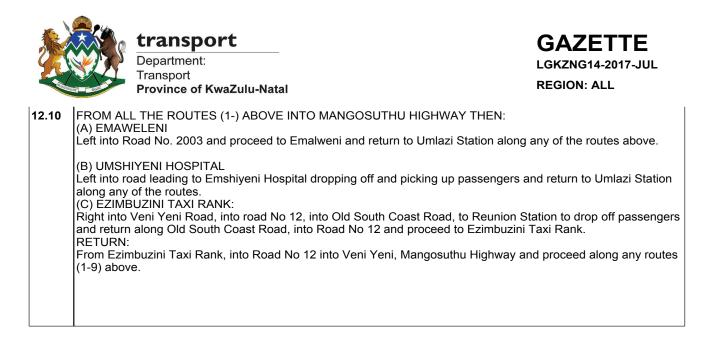
FOR UMLAZI.

	transport       Department:       Transport       Province of KwaZulu-Natal	GAZETTE LGKZNG14-2017-JUL REGION: ALL
12.13	FROM ALL THE ROUTES (1 – 9) ABOVE INTO MANGOSUTHU HIGHWAY THEN.	
	10. (A.) EMAWELENI: LEFT INTO ROAD NO. 2003 AND PROCEED TO EMAWELEN UMLAZI STATION ALONG ANY OF THE ROUTES ABOVE.	NI AND RETURN TO
	10. (B.) UMSHIYENI HOSPITAL: LEFT INTO A ROAD LEADING TO EMSHIYENI HO AND PICKING UP PASSENGERS AND RETURN TO UMLAZI STATION ALONG AN ABOVE.	
	10. (C.) EZIMBUZINI TAXI RANK: RIGHT INTO VENI YENI ROAD, INTO ROAD NO. COAST ROAD, TO REUNION STATION TO DROP OFF PASSENGERS AND RETU COAST ROAD, INTO ROAD NO. 12 AND PROCEED TO EZIMBUZINI TAXI RANK.	
	RETURN.	
	FROM EZIMBUZINI TAXI RANK, INTO ROAD NO. 12 INTO VENI YENI, MANGOSU PROCEED ALONG ANY OF ROUTES (1-9) ABOVE.	THU HIGHWAY AND
	10 (D.) UMLAZI TO DURBAN: (I) PINE STREET NORTH TAXI RANK: INTO THE M4, RIGHT INTO WEST STREET STREET	, FIELD STREET, PINE
	(II) UNIVERSITY AVENUE TAXI RANK: INTO M4, LEFT INTO MOORE ROAD, WAR STREET, RIGHT INTO GREY STREET, PINE, RUSSEL, LEOPOLD ROAD, MARKE UNIVERSITY AVENUE T/R.	
	(III) POINT ROAD: WEST STREET, RIGHT INTO POINT ROAD, RIGHT INTO BAY T SHEPSTONE STREET, LEFT INTO PINE STREET TO PINE STREET OR UNIVERS	
	(IV) DALTON TAXI RANK: M4 (SOUTHERN FREEWAY), LEFT EDWIN SWALES OF SOUTH COAST ROAD, INTO EDWIN SWALES VC DRIVE, INTO UMBILO ROAD, O ROAD, RIGHT INTO SYDNEY ROAD / WILLIAMS ROAD TO DALTON TAXI RANK. COAST ROAD, WISELY ROAD, MAYDON ROAD, LEFT INTO MOORE ROAD, INTO SYDNEY ROAD, INTO DALTON ROAD TAXI RANK.	GALE STREET, MOORE ALTERNATIVELY SOUTH
	(V) CLAIRWOOD: (A) CLAIRWOOD VIA MONTCLAIR – MANGOSUTHU HIGHWAY, LEFT OLD SOUT INTO PENDLEBURY ROAD, RIGHT INTO LEISCESTER ROAD, LEFT INTO KENYO INTO MONTCLAIR ROAD, RIGHT INTO WOOD ROAD, INTO ROLAND CHAPMAN BLAMEY ROAD, RIGHT INTO SOUTH COAST ROAD, MANGOSUTHU HIGHWAY U	ON HOWDEN ROAD, RIGHT DRIVE, RIGHT INTO
	(B) CLAIRWOOD – MANGOSUTHU HIGHWAY, OLD SOUTH COAST ROAD, SOU INTO SIRDAR ROAD, AND RETURN ALONG SOUTH COAST ROAD, RIGHT INTO UMLAZI.	
	RESTRICTION : NO PICKING UP OF PASSENGERS WITHIN THE MONTCLAIR AN PENDLEBURY ROAD UNTIL REACHING SOUTH COAST ROAD.	REA FROM ENTERING
	(VI) JACOBS:	
	<ul> <li>(A). MANGOSUTHU HIGHWAY, M4 (SOUTHERN FREEWAY), HIMALAYAS ROAD DURANTA ROAD, LEFT INTO LANSDOWNE ROAD, RIGHT INTO LERWICK ROAD CHAMBERLAIN ROAD, LEFT INTO BLUFF ROAD, LEFT INTO SOUTH COAST ROAD SOME ROUTE TO UMLAZI.</li> <li>(B).JACOBS VIA WERNA- MANGOSUTHU HIGHWAY, SOUTH COAST ROAD, RIG ROAD, CONTINUE ALONG HIMALAYAS ROAD AND CONTINUE AS PER ROUTE (</li> </ul>	), LEFT INTÓ AD OR RETURN ALONG HT INTO HIMALAYAS

		<b>transport</b> Department: Transport <b>Province of KwaZulu-Nata</b>		GAZETTE LGKZNG14-2017-JUL REGION: ALL
12.14		ILAZI WEST TAXI ASSOCIA	TION.	
	DURBAN	METRO-DURBAN METRO.		
	ROAD, LE	FT INTO ROAD NO 804, INT UTHU HIGHWAY AND PROC	COAD AND UKHOZI ROAD (UMLAZI STATIO O ZIHLAHLA ROAD, RIGHT INTO UKHOZI CEED TO CNR RD 1202 AND MANGOSUTH	RÓAD, LEFT INTO
12.15	UMLAZI T	O DURBAN.		
	(I)PINE ST STREET	REET NORTH TAXI RANK I	NTO THE M4, RIGHT INTO WEST STREET	, FIELD STREET, PINE
	(II)UNIVEF	SOLDIERS WAY, PINE STRE	NTO M4, LEFT INTO MOORE ROAD, WAR EET, RUSSELL STREET, LEOPOLD ROAD,	
	(III)POINT ROAD, IN		ANK. ", RIGHT INTO POINT ROAD, WATERFROM AY TERRACE, STANGER STREET, PINE \$	
	SOUTH C ROAD, RI COAST R	OAST ROAD, INTO ÈDWIN S GHT INTO SYDNEY ROAD/ \ OAD, WISELY ROAD, MAYD DNEY ROAD, INTO DALTON	ERN FREEWAY), LEFT EDWIN SWALES C GWALES VC DRIVE, INTO UMBILO ROAD, WILLIAMS ROAD TO DALTON TAXI RANK. ON ROAD, LEFT INTO MOORE ROAD, INT I ROAD TAXI RANK.	GALE STREET, MOORE ALTERNATIVELY SOUTH
	(À) CLAIR INTO PEN INTO MON BLAMEY F (B) CLAIF INTO SIRI	WOOD VIA MONTCLAIR - M IDLEBURY ROAD, RIGHT IN NTCLAIR ROAD, RIGHT INTO ROAD, RIGHT INTO SOUTH RWOOD – MANGOSUTHU HI	ANGOSUTHU HIGHWAY, LEFT OLD SOUT TO LEICESTER ROAD, LEFT INTO KENYC D WOOD ROAD, INTO ROLAND CHAPMAN COAST ROAD, MANGOSUTHU HIGHWAY, GHWAY, OLD SOUTH COAST ROAD, SOU LONG SOUTH COAST ROAD, RIGHT INTO	N HOWDEN ROAD, RIGHT I DRIVE, RIGHT INTO UMLAZI. JTH COAST ROAD, RIGHT
	PENDLEB	URY ROAD UNTIL REACHIN	PASSENGERS WITHIN THE MONTCLAIR A IG SOUTH COAST ROAD.	AREA FROM ENTERING
		GOSUTHU HIGHWAY, M4 (S ROAD, LEFT INTO LANSD	OUTHERN FREEWAY), HIMALAYAS ROAI DWNE ROAD, RIGHT INTO LERWICK ROA	
	ROAD, LE UMLAZI.	FT INTO BLUFF ROAD, LEF	T INTO SOUTH COAST ROAD OR RETURI	N ALONG SOME ROUTE TO
		ONTINUE ALONG HIMALAYA	ITHU HIGHWAY, SOUTH COAST ROAD, R S ROAD AND CONTINUE AS PER ROUTE	
	MANGOS RIGHT IN INTO TAR INTO BLU RIGHT IN	JTHU HIGHWAY, M4 (SOUT TO DURANTA ROAD, LEFT I A ROAD, INTO RICHARSON FF ROAD (M16), AND PROC	HERN FREEWAY), HIMALAYAS OFF-RAM NTO TARA ROAD, INTO GRAYS INN ROAI ROAD, INTO WESELY ROAD LEFT INTO EED TO SOUTH COAST ROAD LEFT INTO Y AND PROCEED TO STARTING POINT A	D, AND PROCEED RIGHT LIGHTHOUSE ROAD, LEFT D SOUTH COAST ROAD,
	CONDITIC	ONS: NO PICKING UP OF PA	SSENGERS ALONG THE ROUTE OTHER	THAN THOSE D.

			<b>transport</b> Department: Transport Province of KwaZulu-Natal			GAZETTE LGKZNG14-2017-JUL REGION: ALL
1)	Ар	plication N	Number: APP0090349	2)	Gazette Number: LG	KZNG14-2017-JUL
3)	ĪD	<b>NO</b> . 71012	E MBONGWA 80378083 IMBALI 18,BB,& 14 TAXI ASSOCIATION	4)	Applicant Address: PO BOX214 PLESSISLAER 3201	
5)		isting Lice NO. 40012	ence Holder: MC MBONGWA 35157082	6)	Existing Licence Hol 159 GLEN ROAD MONTCLAIR DURBAN KWA-ZULU NATAL 4004	lder Address:
7)		<b>pe of appl</b> i PERATING	ication: DECEASED TRANSFER AND NEW LICENCE	8)	Operating Licence N	umber: LKNKZN0119150
9)	Ve	hicle Type	: MINIBUS TAXI	10)	1 X 9-16 (SEATED) +	0 (STANDING)
11)	Re	gion: UMG	GUNGUNDLOVU			
12.1		Route 1 IN	IBALI UNIT BB TO SLATTER STREET PIETE	RMAF	RITZBURG	
	From Taxi Rank at Unit BB along N1 Road, into N10 road, into Willowfontein road, into FJ Sithole road, left into Sutherland road, right into Edendale Road, right into Longmarket Street, (Jabu Ndlovu Street), left into Retief Street, left into Pietermaritz Street to destination at Slatter Street Taxi Rank Pietermaritzburg. From Slatter Street Taxi Rank into Pietermaritz Street to West Street Taxi Rank, right into Loop Street, into Edendale Road, left into Sutherland, right into FJ Sithole into Willowfontein Road to N10 into Taxi Rank at Unit BB RESTRICTION NO PICKING UP AND DROPPING OFF OFF ENROUTE BETWEEN UNIT BB AND RANK IN					i Street), left into Retief itzburg. into Loop Street, into 10 into Taxi Rank at Unit BB
12.2	,		ARITZBURG CENTRAL			
		Route 2 IMBALI UNIT 18 TO SLATTER STREET PIETERMARITZBURG From rank at Imbali Unit 18 along Road T3 into Willowfontein Road from here same route as Route 1: From Taxi Rank at Unit BB along N1 road, into N10 road, into Willowfontein Road,into FJ Sithole Road, left into Sutherland Road, right into Edendale Road, right into Longmarket Street, (Jabu Ndlovu Street), left into Retief Street, left into Pietermaritz Street to destination at Slatter Street Rank Pietermaritzburg. From Slatter Street Rank into Pietermaritz Street to West Street Rank, into West Street, right into Loop Street, into Edendale Road left into Sutherland , right into FJ Sithole into Willowfontein Road into T3 to rank in Unit 18 RESTRICTION SAME RESTRICTION AS IN ROUTE 1				

		<b>transport</b> Department: Transport <b>Province of KwaZulu-Natal</b>			GAZETTE LGKZNG14-2017-JUL REGION: ALL
1)	Application	Number: APP0090355	2)	Gazette Number: LGP	KZNG14-2017-JUL
3)	ID NO. 54092	ND NGOBESE 250554084 : M.N.R (UMLAZI WEST) TAXI ASSOCIATION	4)	Applicant Address: J 511 FUDU ROAD P O UMLAZI T/SHIP DURBAN KWA-ZULU NATAL 4066	
5)	Existing Lic ID NO. 5306	ence Holder: SV NGOBESE 185534084	6)	Existing Licence Hole D 1585 UMLAZI TOWI UMLAZI KWAZULU-NATAL KWA-ZULU NATAL 4031	
7)	Type of app	lication: DECEASED TRANSFER	8)	Operating Licence N	umber: LKNKZN018300
9)		e: NOT AVAILABLE	10)	1 X 21 (SEATED) + 0	(STANDING)
11) 12.1					
	M.N.R. UMLAZI WEST TAXI ASSOCIATION Route 1 From the corner of Nqewele Road and Ukhozi Road (Umlazi Station) along Ngqwele Road, left into Road No 804, into Zihlahla Road, Right into Ukhozi Road, left into Mangosuthu Highway and proceed to cnr rd 1202 and Mangosuthu Highway (Ezindongeni).				
12.2	From Cor	mer Ngqwele Road and Ukhozi Road (Umlazi S and proceed to corner of road 1202 and Mango			
12.3	Mangosu	the corner of Ngqwele Road and Ukhozi Road( thu Highway, left into Josiah Dlamini Road, into thu Highway and proceed to Ezindongeni.			
12.4	Mangosu left into M	the corner of Ngqwele Road and Ukhozi Road( thu Highway, left into Josiah Dlamini Road, righ Ipevu Road, left into Scqalaba Avenue, right into right into Mangosuthu Highway and proceed Ez	t into l D Mpe	Mpevu Road, left intoRo vu Road, right into Road	ad no.108075 and return,
12.5		he corner of Ngqwele Road and Ukhozi Road(U load no.1204 and proceed to Ezindongeni.	mlazi	Station), along Ngqwele	e Road, into Road no.1103,
12.6	Mangosu Ezindong		d no.1	203, right into Road no.	1204 and proceed to
12.7	Highway,	corner of Ngqwele Road and Ukhozi Road (Umla right into Road no.1204, left into Road no.1203 gosuthu Highway and proceed to Ezindongeni.			
12.8	right into left into M right into	he corner of Ngqwele Road and Ukhozi Road (L Mabhudu Road, left into Mqangala Road, right i Iqangala Road, right into Maphitha Road, and re Mabhuda Road, right into Road No.1103, left in	nto Ma eturn a to Roa	aphutha Road, and retur along Maphutha Road, k ad No.1204 and proceed	rn along Maphitha Road, eft into Mqangala Road, I to Ezindongeni.
12.9	Highway,	corner of Ngqwele Road and Ukhozi Road (Umla left into Road No. 403, right into Veni Yeni Roa thu Highway.			



	transport Department:	GAZETTE LGKZNG14-2017-JUL
ALLAR SALVE	Transport <b>Province of KwaZulu-Natal</b>	REGION: ALL
	I TO DURBAN eet North Taxi Rank into the M4, right into Wes	t Street, Field Street, Pine Street
	ity Avenue Taxi Rank into M4, left into Moore R Issell Street, Leopold Road, Market Road, Serv	load, Warwick Avenue, Alice Street, Soldiers Way, Pi ce Road, University Avenue Taxi Rank
Bay Terra (iv) Dalton Edwin Sw Dalton Ta	ce, Stanger Street, Pine Street to University Av n Taxi Rank: M4 (Southern Freeway), left Edwin ales VC Drive, into Umbilo Road, Gale Street, M	Swales off -ramp, right into South Coast Road, into loore Road, right into Sydney Road/ Williams Road t y Road, Maydon Road, left into Moore Road, into
into Leice	ood via Montclair - Mangosuthu Highway, left O	ld South Coast Road, left into Pendlebury Road, righ into Montclair Road, right into Wood Road, into Rola Coast Road, Mangosuthu HighwayUmlazi
return alor RESTRIC	ng South Coast Road, right into Mangosuthu Hi	ITHIN THE MONTCLAIR AREA FROM ENTERING
(vi) Jacob	s:	
Duranta R Road, left (b). Jacob	osuthu Highway, M4 (Southern Freeway), Hima coad, left into Lansdowne Road, right into Lerwi into Bluff Road, left into South Coast Road or r os via Werna- Mangosuthu Highway, South Coa s Road and continue as per route (a) above.	ck Road, left into Chamberlain
(vii) Bluff:		
left into Ta Road left	ara Road, into Grays Inn Road, and proceed rig	is off-ramp into Services Road, right into Duranta Ro iht into Tara Road, into Richarson Road, into Wesely i, and proceed to South Coast Road left into South C rting point as per the forward route in reverse.
CONDITIC FOR UML		ONG THE ROUTE OTHER THAN THOSE DESTINED
From Ezin Inanda Ro Stops and	oad (M21) to Springfield Industrial Area , droppin I turn left into Seacow Lake Road and return alc	rom Mangosuthu Highway into and along N2, right in ng off passengers and picking up at designated Taxi ng SeaCow Lake Road to Inanda Road (M21) at left onto N2 and return to Umlazi along the same rout
	ONS: NO PASSENGERS MAY BE PICKED UP COW LAKE ROAD, OTHER THAN THOSE DE	AT SPRINGFIELD PARK OR ALONG INANDA ROA

		transport Department: Transport Province of KwaZulu-Nata	I	GAZETTE LGKZNG14-2017-JUL REGION: ALL
12.12	Mangosuth Stapleton Street, righ 11.2- Old I Mangosuth Road, left 11.3- Wes Mangosuth right into A	New Germany hu Highway, N2 fREEWAY, n Road, left into Old Main Road nt into Hill Street and proceed Main Road hu Highway, N2 Freeway, N3 into Old Main Road, left into o tmead hu Highway, N2 Freeway, N3 Nert Road, left into Alexande	3(Western Freeway), M13, left into Eden R I, right intoEskim Road, left into Shepstone to Taxi Rank Western Freeway, M13 left into Eden Roa Crompton Street, right into Hill Street and p Western Freeway, right into Richmond Ro er Road, left into Trafford Road, right into G compton Street, right into Hill Street and pro-	Road, right into Crompton d, off-ramp right into Stapleton roceed to Taxi Rank. ad, left into Westmead Road, illits Road, left into Richmond
12.13	M4(Southe into Umbile Alternative	o Road, Gale Street, Moore F	les off-ramp, right into South Coast Road, i Road, right into Sydney Road / Williams Roa / Road, Maydon Road, left into Moore Roa	ad to Dalton Taxi Rank.
	Leiscester	ood via Montclair - Mangosuth Road, left intop Kenyon How	nu Highway, left Old South Coast, left into F den Road, right into Montclair Road, right i , right into South Coast Road, Mangosuthu	nto Wood Road, into Roland
			ast Road, South Coast Road, right into Sirc nu HighwayUmlazi.	lar Road, and return along
		TION : NO PICKING UP OF F SURY ROAD UNTIL REACHI	PASSENGERS WITHIN THE MONTCLAIR NG SOUTH COAST ROAD.	ARE FROM ENTERING
	(Vii) Bluff			
	left into Ta Road left in	ra Road into Grays Inn Road nto Lighthouse Road left into	eeway), Himalayas off- ramp into Services and proceed right into Tara Road,into Rich Bluff Road (M16) and proceed to South Co nd proceed to Starting point as per the forw	nardson Road into Weseley bast Road Left into South Coast
	CONDITIC FOR UML		SSENGERS ALONG THE ROUTE OTHE	R THAT THOSE DESTINATED

		transport Department: Transport Province of KwaZulu-N	latal		GAZETTE LGKZNG14-2017-JUL REGION: ALL
12.14	10. (A.) E Left int	L THE ROUTES (1 – 9) A MAWELENI:		THU HIGHWAY THEN: turn to Umlazi Station alo	ng any
	Left int	MSHIYENI HOSPITAL: o a road leading to Emshi urn to Umlazi Station alor		ff and picking up passeng e.	ers
	Right in Station and pro RETUR	to Drop off passengers a oceed to Ezimbuzini Taxi	nd return along Old Sout Rank. xi Rank, into Road no. 12	h Coast Road, to Reunior h Coast Road, into Road ? into Veni Yeni, Mangosu	no. 12
		MLAZI TO DURBAN: reet North Taxi Rank: Into	the M4, right into West \$	Street, Field Street, Pine S	Street
		sity Avenue Taxi Rank: In le, Russel, Leopold Road		ad, Warwick Avenue, Alic Jniversity Avenue T/R.	e Street, Right into Grey
		Road: West Street, right ir t to Pine Street or Univer		Bay Terrace, right into SI	nepstone Street, left into
	Edwin Sw Dalton Ta	ales VC Drive, into Umbil	o Road, Gale Street, Moo th Coast Road, Wisely R	oad, Maydon Road, Left i	ey Road / Williams Road to
	Pendlebur Montclair	ood via Montclair – Mang y Road, right into Leisces	ter Road, left into Kenyo ad, into Roland Chapmar	South Coast Road, left in n Howden Road, Right int n Drive, right into Blamey Umlazi.	to o
	return alor RESTRIC	ng South Coast Road, rigl	nt into Mangosuthu Highv OF PASSENGERS WITH	HIN THE MONTCLAIR AF	
	(vi) Jacob	3:			
	Duranta R Road, left (b). Jacot	oad, left into Lansdowne into Bluff Road, left into S	Road, right into Lerwick I couth Coast Road or retu u Highway, South Coast	/as Road off-ramp, right ir Road, left into Chamberlai rn along some route to Ur Road, right into Himalaya	n nlazi.
	left into Ta Road left l	ra Road, into Grays Inn F nto Lighthouse Road, left	Road, and proceed right into Bluff Road (M16), a	into Tara Road, into Richa	st Road left into South Coast
	CONDITIC FOR UML		PASSENGERS ALONC	G THE ROUTE OTHER T	HAN THOSE DESTINED



## transport

Department: Transport Province of KwaZulu-Natal

## GAZETTE LGKZNG14-2017-JUL

REGION: ALL

**12.15** Route 0 CHARTER SERVICE

CHARTER SERVICE FROM APPROVED TAXI RANK IN UMLAZI (M.N.R. UMLAZI WEST) TO POINTS WITHIN THE PROVINCE OF KWAZULU-NATAL ONLY. NO PICKING UP OR SETTING DOWN OF PASSENGERS EN ROUTE.

K		24	trancnart	0 A 75775			
2			<b>transport</b> Department:				GAZETTE
2			Transport				LGKZNG14-2017-JUL REGION: ALL
	SISUKUS	RE SUI	Province of KwaZ	ulu-Natal			REGION. ALL
1)	Ар	plication N	lumber: APP00903	364	2)	Gazette Number: LG	KZNG14-2017-JUL
3)	ıр	NO. 54092		EST) TAXI ASSOCIATION	4) N	Applicant Address: J 511 FUDU ROAD P O UMLAZI T/SHIP DURBAN KWA-ZULU NATAL 4066	
5)		isting Lice NO. 53061	nce Holder: SV NG 85534084	GOBESE	6)	Existing Licence Hol J 511 UMLAZI T/SHIF UMLAZI, DURBAN KWA-ZULU NATAL 4031	
7)	Ту	pe of appli	cation: DECEASEI	D TRANSFER	8)	Operating Licence N LGKZN1203000458	umber:
9)	Ve	hicle Type	: BUS		10)	1 X 22 (SEATED) + 0	(STANDING)
11)							
12.1	2.1 FROM THE CORNER OF NGQWELE ROAD AND UKHOZI ROAD (UMLAZI STATION), ALONG NGQWELE ROAD, INTO ROAD NO.1103, LEFT INTO ROAD NO.1204 AND PROCEED TO EZINDONGENI.						
12.2		LEFT INTO ROAD NO	D MANGOSUTHU H	HIGHWAY, RIGHT INTO F PHILA NDWANDWE ROA	ROAD	NO.1204, LEFT INTO R	
12.3		ROAD, IN MAPHUTH MAPHITH	FO ROAD NO.1103 IA ROAD, AND RE <sup></sup> A ROAD, AND RET A ROAD, RIGHT IN		J ROAI A ROA A ROA	D, LEFT INTO MQANG. D, LEFT INTO MQANG D, LEFT INTO MQANG	ALA ROAD, RIGHT INTO ALA ROAD, RIGHT INTO ALA ROAD, RIGHT INTO
12.4	•			NK IN UMLAZI (M.N.R. UI ) PICKING UP OR SETTII			ITHIN THE PROVINCE OF S EN ROUTE.
12.5		INTO MAN	CORNER NGQWEL IGOSUTHU HIGHW (EZINDONGENI).	E ROAD AND UKHOZI R VAY, AND PROCEED TO	OAD ( CORN	UMLAZI STATION), AL IER OF ROAD 1202 AN	ONG UKHOZI ROAD, LEFT ID MANGOSUTHU
12.6		ROAD, RIO	GHT INTO MANGO	QWELE ROAD AND UKH SUTHU HIGHWAY, LEFT RIGHT INTO MANGOSUT	INTO	JOSIAH DLAMINI ROA	D, INTO ROAD NO.1102,
12.7		RIGHT INT LEFT INTO RIGHT INT	TO MANGOSUTHU DROAD NO.108075 TO MPEVU ROAD,	QWELE ROAD AND UKH HIGHWAY, LEFT INTO J AND RETURN, LEFT INT RIGHT INTO ROAD NO.1 ND PROCEED EZINDON	OSIAH TO MP 002, L	I DLAMINI ROAD, RIGI EVU ROAD, LEFT INT	O SCQALABA AVENUE,
12.8		ROAD, LE	FT INTO MANGOS	QWELE ROAD AND UKH UTHU HIGHWAY, RIGHT ROCEED TO EZINDONG	INTO		
12.9		LEFT INTO	MNAGOSUTHU H	ELE ROAD AND UKHOZI I HIGHWAY, LEFT INTO RO J ROAD, LEFT INTO MAN	DAD N	Ò. 403, RIGHT INTỐ VI	LONG NGQWELE ROAD, ENI YENI ROAD, RIGHT

	<b>transport</b> Department:         Transport         Province of KwaZulu-Natal	GAZETTE LGKZNG14-2017-JUL REGION: ALL
12.10	FROM ALL THE ROUTES (1-) ABOVE INTO MANGOSUTHU HIGHWAY THEN: (A) EMAWELENI	
	LEFT INTO ROAD NO. 2003 AND PROCEED TO EMALWENI AND RETURN TO U ANY OF THE ROUTES ABOVE.	MLAZI STATION ALONG
	(B) UMSHIYENI HOSPITAL LEFT INTO ROAD LEADING TO EMSHIYENI HOSPITAL DROPPING OFF AND PIC	CKING UP PASSENGERS
	AND RETURN TO UMLAZI STATION ALONG ANY OF THE ROUTES.	
	RIGHT INTO VENI YENI ROAD, INTO ROAD NO 12, INTO OLD SOUTH COAST R STATION TO DROP OFF PASSENGERS AND RETURN ALONG OLD SOUTH CO. 12 AND PROCEED TO EZIMBUZINI TAXI RANK.	
	RETURN: FROM EZIMBUZINI TAXI RANK, INTO ROAD NO 12 INTO VENI YENI, MANGOSU PROCEED ALONG ANY ROUTES (1-9) ABOVE.	ITHU HIGHWAY AND
12.11	UMLAZI TO PINETOWN.	
	11.1- VIA NEW GERMANY.	
	MANGOSUTHU HIGHWAY, N2 FREEWAY, N3 (WESTERN FREEWAY), M13, LEF RAMP RIGHT INTO STAPLETON ROAD, LEFT INTO OLD MAIN ROAD, RIGHT IN INTO SHEPSTONE ROAD, RIGHT INTO CROMPTON STREET, RIGHT INTO HILL TO TAXI RANK.	TO ESKIM ROAD, LEFT
	11.2- OLD MAIN ROAD.	
	MANGOSUTHU HIGHWAY, N2 FREEWAY, N3 WESTERN FREEWAY, M13 LEFT RAMP RIGHT INTO STAPLETON ROAD, LEFT INTO OLD MAIN ROAD, LEFT INT RIGHT INTO HILL STREET AND PROCEED TO TAXI RANK.	
	11.3- WESTMEAD.	
	MANGOSUTHU HIGHWAY, N2 FREEWAY, N3 WESTERN FREEWAY, RIGHT INT INTO WESTMEAD ROAD, RIGHT INTO ALBERT ROAD, LEFT INTO ALEXANDER TRAFFORD ROAD, RIGHT INTO GILLITS ROAD, LEFT INTO RICHMOND ROAD, RIGHT INTO CROMPTON STREET, RIGHT INTO HILL STREET AND PROCEED	ROAD, LEFT INTO INTO OLD MAIN ROAD,

		<b>transport</b> Department: Transport Province of KwaZulu-Natal	GAZETTE LGKZNG14-2017-JUL REGION: ALL
12.12	DALTON	TAXI RANK	
	INTO EDV	(SOUTHERN FREEWAY), LEFT EDWIN SWALES OFF-RAMP, RIGHT IN VIN SWALES VC DRIVE, INTO UMBILO ROAD, GALE STREET, MOORE I ROAD / WILLIAMS ROAD TO DALTON TAXI RANK.	
		TIVELY SOUTH COAST ROAD, WESLEY ROAD, MAYDON ROAD, LEFT LIAMS ROAD / SYDNEY ROAD, INTO DALTON TAXI RANK.	INTO MOORE ROAD,
	PÉNDLEB	WOOD: WOOD VIA MONTCLAIR - MANGOSUTHU HIGHWAY, LEFT OLD SOUTH URY ROAD, RIGHT INTO LEISCESTER ROAD, LEFT INTOP KENYON H NTCLAIR ROAD, RIGHT INTO WOOD ROAD, INTO ROLAND CHAPMAN I ROAD, RIGHT INTO SOUTH COAST ROAD, MANGOSUTHU HIGHWAY U	OWDEN ROAD, RIGHT DRIVE, RIGHT INTO
	(B) CLAIR MANGOSI AND RETI	WOOD UTHU HIGHWAY, OLD SOUTH COAST ROAD, SOUTH COAST ROAD, R JRN ALONG SOUTH COAST ROAD, RIGHT INTO MANGOSUTHU HIGH\	IGHT INTO SIRDAR ROAD, WAY UMLAZI.
		TION : NO PICKING UP OF PASSENGERS WITHIN THE MONTCLAIR AR URY ROAD UNTIL REACHING SOUTH COAST ROAD.	E FROM ENTERING
	(VII) BLUF	F	
	ROAD RIG RIGHT IN ROAD LEI COAST R	NGOSUTHU HIGHWAY, M4 (SOUTHERN FREEWAY), HIMALAYAS OFF GHT INTO DURANTA ROAD LEFT INTO TARA ROAD INTO GRAYS INN F TO TARA ROAD, INTO RICHARDSON ROAD INTO WESELEY ROAD LEF FT INTO BLUFF ROAD (M16) AND PROCEED TO SOUTH COAST ROAD OAD RIGHT INTO MANGOSUTHU HIGHWAY AND PROCEED TO START D ROUTE IN REVERSE.	ROAD AND PROCEED TT INTO LIGHTHOUSE LEFT INTO SOUTH
		NS: NO PICKING UP OF PASSENGERS ALONG THE ROUTE OTHER T	HAT THOSE DESTINATED

FOR UMLAZI.

	transport         Department:         Transport         Province of KwaZulu-Natal	GAZETTE LGKZNG14-2017-JUL REGION: ALL
12.13	FROM ALL THE ROUTES (1 – 9) ABOVE INTO MANGOSUTHU HIGHWAY THEN.	
	10. (A.) EMAWELENI: LEFT INTO ROAD NO. 2003 AND PROCEED TO EMAWELE UMLAZI STATION ALONG ANY OF THE ROUTES ABOVE.	NI AND RETURN TO
	10. (B.) UMSHIYENI HOSPITAL: LEFT INTO A ROAD LEADING TO EMSHIYENI HO AND PICKING UP PASSENGERS AND RETURN TO UMLAZI STATION ALONG AN ABOVE.	
	10. (C.) EZIMBUZINI TAXI RANK: RIGHT INTO VENI YENI ROAD, INTO ROAD NO COAST ROAD, TO REUNION STATION TO DROP OFF PASSENGERS AND RETU COAST ROAD, INTO ROAD NO. 12 AND PROCEED TO EZIMBUZINI TAXI RANK.	JRN ALONG OLD SOUTH
	RETURN.	
	FROM EZIMBUZINI TAXI RANK, INTO ROAD NO. 12 INTO VENI YENI, MANGOSU PROCEED ALONG ANY OF ROUTES (1-9) ABOVE.	ITHU HIGHWAY AND
	10 (D.) UMLAZI TO DURBAN: (I) PINE STREET NORTH TAXI RANK: INTO THE M4, RIGHT INTO WEST STREET STREET	Γ, FIELD STREET, PINE
	(II) UNIVERSITY AVENUE TAXI RANK: INTO M4, LEFT INTO MOORE ROAD, WAF STREET, RIGHT INTO GREY STREET, PINE, RUSSEL, LEOPOLD ROAD, MARKE UNIVERSITY AVENUE T/R.	
	(III) POINT ROAD: WEST STREET, RIGHT INTO POINT ROAD, RIGHT INTO BAY SHEPSTONE STREET, LEFT INTO PINE STREET TO PINE STREET OR UNIVERS	
	(IV) DALTON TAXI RANK: M4 (SOUTHERN FREEWAY), LEFT EDWIN SWALES OI SOUTH COAST ROAD, INTO EDWIN SWALES VC DRIVE, INTO UMBILO ROAD, ROAD, RIGHT INTO SYDNEY ROAD / WILLIAMS ROAD TO DALTON TAXI RANK. COAST ROAD, WISELY ROAD, MAYDON ROAD, LEFT INTO MOORE ROAD, INTO SYDNEY ROAD, INTO DALTON ROAD TAXI RANK.	GALE STREET, MOORE ALTERNATIVELY SOUTH
	(V) CLAIRWOOD: (A) CLAIRWOOD VIA MONTCLAIR – MANGOSUTHU HIGHWAY, LEFT OLD SOU <sup>-</sup> INTO PENDLEBURY ROAD, RIGHT INTO LEISCESTER ROAD, LEFT INTO KENYO INTO MONTCLAIR ROAD, RIGHT INTO WOOD ROAD, INTO ROLAND CHAPMAN BLAMEY ROAD, RIGHT INTO SOUTH COAST ROAD, MANGOSUTHU HIGHWAY	ON HOWDEN ROAD, RIGHT DRIVE, RIGHT INTO
	(B) CLAIRWOOD – MANGOSUTHU HIGHWAY, OLD SOUTH COAST ROAD, SOU INTO SIRDAR ROAD, AND RETURN ALONG SOUTH COAST ROAD, RIGHT INTO UMLAZI.	
	RESTRICTION : NO PICKING UP OF PASSENGERS WITHIN THE MONTCLAIR A PENDLEBURY ROAD UNTIL REACHING SOUTH COAST ROAD.	REA FROM ENTERING
	(VI) JACOBS:	
	(A). MANGOSUTHU HIGHWAY, M4 (SOUTHERN FREEWAY), HIMALAYAS ROAD DURANTA ROAD, LEFT INTO LANSDOWNE ROAD, RIGHT INTO LERWICK ROAD CHAMBERLAIN ROAD, LEFT INTO BLUFF ROAD, LEFT INTO SOUTH COAST RO SOME ROUTE TO UMLAZI. (B).JACOBS VIA WERNA- MANGOSUTHU HIGHWAY, SOUTH COAST ROAD, RIG ROAD, CONTINUE ALONG HIMALAYAS ROAD AND CONTINUE AS PER ROUTE	D, LEFT INTÓ DAD OR RETURN ALONG GHT INTO HIMALAYAS

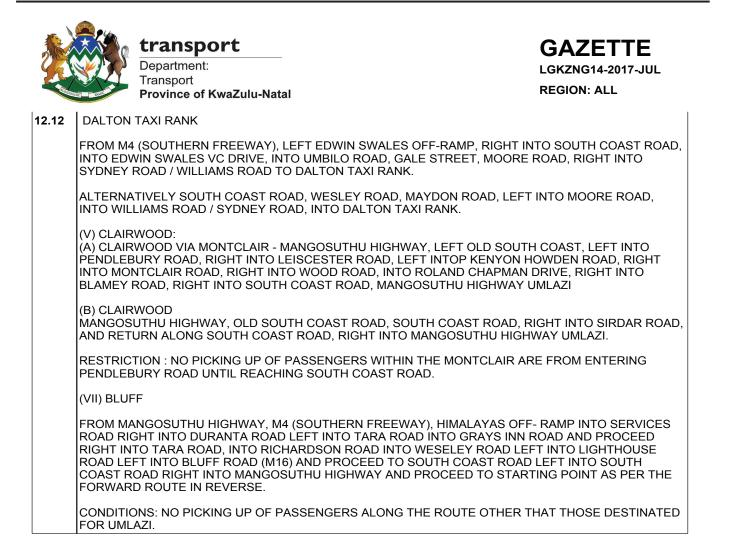
		<b>transport</b> Department: Transport Province of KwaZulu-Nata		GAZETTE LGKZNG14-2017-JUL REGION: ALL
12.14		ILAZI WEST TAXI ASSOCIA	TION.	
	DURBAN	METRO-DURBAN METRO.		
	ROAD, LE	FT INTO ROAD NO 804, INT UTHU HIGHWAY AND PROC	COAD AND UKHOZI ROAD (UMLAZI STATI) O ZIHLAHLA ROAD, RIGHT INTO UKHOZI CEED TO CNR RD 1202 AND MANGOSUTH	RÓAD, LEFT INTO
12.15	UMLAZI T	O DURBAN.		
	(I)PINE ST STREET	REET NORTH TAXI RANK I	NTO THE M4, RIGHT INTO WEST STREET	, FIELD STREET, PINE
	(II)UNIVEF	RSITY AVENUE TAXI RANK SOLDIERS WAY, PINE STRE IVERSITY AVENUE TAXI RA	INTO M4, LEFT INTO MOORE ROAD, WAR EET, RUSSELL STREET, LEOPOLD ROAD	RWICK AVENUE, ALICE , MARKET ROAD, SERVICE
	(III)POINT ROAD, IN	ROAD INTO WEST STREET	A RIGHT INTO POINT ROAD, WATERFROM AY TERRACE, STANGER STREET, PINE S	
	(IV) DALT SOUTH C ROAD, RI COAST R	ON TAXI RANK: M4 (SOUTH OAST ROAD, INTO EDWIN S GHT INTO SYDNEY ROAD/ \ OAD, WISELY ROAD, MAYD DNEY ROAD, INTO DALTON	ERN FREEWAY), LEFT EDWIN SWALES C SWALES VC DRIVE, INTO UMBILO ROAD, WILLIAMS ROAD TO DALTON TAXI RANK. ON ROAD, LEFT INTO MOORE ROAD, INT I ROAD TAXI RANK.	GALE STREET, MOORE ALTERNATIVELY SOUTH
	(À) CLAIR INTO PEN INTO MON BLAMEY F (B) CLAIF INTO SIRI	WOOD VIA MONTCLAIR - M IDLEBURY ROAD, RIGHT IN NTCLAIR ROAD, RIGHT INTO ROAD, RIGHT INTO SOUTH RWOOD – MANGOSUTHU HI	ANGOSUTHU HIGHWAY, LEFT OLD SOUT TO LEICESTER ROAD, LEFT INTO KENYC D WOOD ROAD, INTO ROLAND CHAPMAN COAST ROAD, MANGOSUTHU HIGHWAY GHWAY, OLD SOUTH COAST ROAD, SOL LONG SOUTH COAST ROAD, RIGHT INTO	ON HOWDEN ROAD, RIGHT N DRIVE, RIGHT INTO UMLAZI. JTH COAST ROAD, RIGHT
		URY ROAD UNTIL REACHIN	PASSENGERS WITHIN THE MONTCLAIR AND SOUTH COAST ROAD.	AREA FROM ENTERING
	(A). MAN	GOSUTHU HIGHWAY, M4 (S ROAD, LEFT INTO LANSD	OUTHERN FREEWAY), HIMALAYAS ROAI DWNE ROAD, RIGHT INTO LERWICK ROA	
	ROAD, LE UMLAZI.	FT INTO BLUFF ROAD, LEF	T INTO SOUTH COAST ROAD OR RETUR	N ALONG SOME ROUTE TO
		ONTINUE ALONG HIMALAYA	ITHU HIGHWAY, SOUTH COAST ROAD, R S ROAD AND CONTINUE AS PER ROUTE	
	MANGOS RIGHT IN INTO TAR INTO BLU RIGHT IN	JTHU HIGHWAY, M4 (SOUT TO DURANTA ROAD, LEFT I A ROAD, INTO RICHARSON FF ROAD (M16), AND PROC	HERN FREEWAY), HIMALAYAS OFF-RAM NTO TARA ROAD, INTO GRAYS INN ROA I ROAD, INTO WESELY ROAD LEFT INTO EED TO SOUTH COAST ROAD LEFT INTO Y AND PROCEED TO STARTING POINT A	D, AND PROCEED RIGHT LIGHTHOUSE ROAD, LEFT D SOUTH COAST ROAD,
	CONDITIC	ONS: NO PICKING UP OF PA	SSENGERS ALONG THE ROUTE OTHER	THAN THOSE D.

		5	transport Department: Transport Province of KwaZ	′ulu-Natal			GAZETTE LGKZNG14-2017-JUL REGION: ALL
1)	Application	on l	Number: APP00903	367	2)	Gazette Number: LG	KZNG14-2017-JUL
	Applicant: PHN BUTHELEZI ID NO. 7209080576085 Association: UMLAZI NORTH TAXI OWNERS ASSOCIATION		4)	Applicant Address: E418 UMLAZI T/SHIP UMLAZI KWAZULU-NATAL KWA-ZULU NATAL 4000			
5)	Existing Licence Holder: NOT APPLICABLE ID NO. NOT APPLICABLE			6)	Existing Licence Hol NOT APPLICABLE	lder Address:	
7)	Type of a	ppli	ication: NEW OPE	RATING LICENCE	8)	Operating Licence N	umber: LKNKZN0147187
9)	Vehicle T	ype	: MINIBUS		10)	1 X 15 (SEATED) + 0	(STANDING)
11)	Region: N	ling	GIZMU 2				
12.1	<ul> <li>Route 1         From approved Taxi Rank Umlazi Station North side into Sokesimbone Road left into King Dingane Borabora turn around to King Dingane, left into Sibusiso Mdakane Road R1902 PICK N' DROP left into Mangosuthu High Way PICK 'N DROP left into Prince Mshiyeni Memorial Hospital, back to Mangosuthu Highway, left into R102, right into M4, left into Moore Road right into Warwick Avenue, turn right to West Street drop passengers along West Street right into Point Road right into Fisher Street, right into Shepstone Street, left into Pine Street, right into Field Street, left into Queen Street Taxi Rank and proceed to Queen Street Rank         OR         "Queen Street, right into Russell Street, left into Leopold Street, left into Market Road, into the Service road behind the English Market, and proceed to the Taxi Rank"         and return as follows:         1.1. From Queen Street Taxi Rank, right into Russell Street, left into Leopold Street, left into Market Road, into Williams Road, left into Moore Road, into Inkosi Albert Luthuli Freeway (M4), and proceed to Umlazi along the forward route in reverse         1.2. From Warwick Avenue Taxi Rank, left into West Street, right into Williams Road, left into Moore Road, into Inkosi Albert Luthuli Freeway (M4), and proceed to Umlazi along the forward route in reverse         NB:NO PICKING UP OF PASSENGERS IN THE CBD ON THE INWARD JOURNEY AND NO DROPPING OFF     </li> </ul>					into Mangosuthu High Way way, left into R102, right into ssengers along West Street Street, right into Field into the Service road eff into Market Road, into seed to Umlazi along the eff into Moore Road, into reverse	
12.2	From A King D Edwin turn rig William Coast	Route 2 From Approved Taxi Rank Umlazi Station North side Sokesimbone Road, left into King Dingane, Borabora turn to King Dingane into Sibusiso Mdakane Road becoming Road R1902, PICK 'N DROP, joining South Coast Road, Edwin Swales VC Drive, M7 right into Sarnia Road pass Rossburgh, right turn Umbilo Road right turn Gale Street turn right into Dalton Road to Approved Taxi Stop in Dalton Road and return from Dalton Road, turn right into Williams Road, into Sydney Road, into Sarnia, Umbilo Road, into Edwin Swales VC Drive (M7), right into South Coast Road, into Mangosuthu Highway (M30), RIGHT INTO rOAD 1902 into Sibusiso Mdakane and proceed as per forward route in reverse to Umlazi Taxi Rank at Umlazi Station North Side					
12.3	From A into Sil into Isi Nwabi	Route 3 From Approved Taxi Rank Umlazi Station North Side along Sokesimbone Road, turn left into King Dingane left into Sibusiso Mdakane Road becoming Road R1902, PICK N'DROP, turn left into Prince Mcwayizeni and turn left into Isipingo Old Main Road left to approved Taxi Rank at Alexandra Road, left into Church Lane, turn right into Nwabi Road back to Isipingo Old Main Road and proceed to Umlazi Taxi Rank along the same route in reverse					
12.4	From A turn an left into R102 t	Appi oun o Pr urn	d back into King Dir ince Mcwahyenzi ar	ngane left into Sibusiso nd turn left into Isipingo n Industrial Area, PICK -	Mdakane Old Main	Road becoming Road Road, turn right into Ra	g Dingane, Borabora Road R1902 PICK 'N DROP, turn ana Road, turn right into n to Umlazi North Taxi Rank

		Cransport Department: Transport Province of KwaZulu-Natal		GAZETTE LGKZNG14-2017-JUL REGION: ALL
12.5	back to King Highway PIC proceed into into Alexandi	Dingane left Sibusiso Mdakane F CK 'N DROP Prince Mshiyeni Men and along the Western Freeway ra Road, Clark Road right into Mc	th Side Sokesimbone turn left King Dir Road becoming Road R1902 PICK 'N I norial Hospital turn left to R102 Umbilo (N3) turn left into M13 and turn left into he same route to Umlazi North Taxi Ra	DROP turn left Mangosuthu Road, Berea Road and Richmond Road, turn right Approved Taxi Stop in
12.6	MUNICIPALI	SENGERS WILL BE PICKED UP ITY FOR SUCH PURPOSES UP OF PASSENGERS WILL BE ON OF THE ASSOCIATION SAV	AND DROPPED OFF IN AREAS DES EFFECTED IN AREAS WHICH DO NO E PASSENGERS WHO ARE BEING (	DT FALL UNDER THE
	PERMISSIO 4. WITHOUT ROUTE AS ( OF PASSEN SUPPLIED T 5. AT RANKS ACCOMMOE HOLD ELSE	N OF THE LANDLORD, A COPY HAVING ENTERED INTO AN A CONTEMPLATED SECTION 88( IGERS ON SUCH ROUTE IS NO TO THE BOARD. S, WHETHER ON STREET OR O DATED IN THE DEMARCATED A WHERE.	PERTY IS NOT PERMITTED WITHOU OF WHICH MUST BE SUPPLIED TO GREEMENT WITH OTHER OPERATO 2)(B) OF ACT 22 OF 2000, THE PICKI T PERMITTED. A COPY OF SUCH AG OFF STREET, ONLY THE TAXIS THA REA MAY OCCUPY THE RANK. EXC	THE BOARD. DRS ON A COMMON NG UP OR SETTING DOWN GREEMENT MUST BE T CAN BE CESS VEHICLES MUST
		NG UP OR SETTING DOWN DO FREEWAY (N3) AND THE M13 E	WN OF PASSENGERS PERMITTED ITHER WAY	ON ROUTE 5 ALONG THE

			transport		GAZETTE
2	ALL SECURING		Transport Province of KwaZulu-Natal		LGKZNG14-2017-JUL REGION: ALL
1)	Ар	plication N	umber: APP0090371	2)	Gazette Number: LGKZNG14-2017-JUL
3)	ID	NO. 54092	) NGOBESE 50554084 M.N.R (UMLAZI WEST) TAXI ASSOCIATION	4)	Applicant Address: J 511FUDU ROAD P O UMLAZI T/SHIP DURBAN KWA-ZULU NATAL 4066
5)	5) Existing Licence Holder: SV NGOBESE 6 ID NO. 5306185534084			6)	Existing Licence Holder Address: J 511 UMLAZI T/SHIP UMLAZI, DURBAN KWA-ZULU NATAL 4031
7)	Ту	pe of appli	cation: DECEASED TRANSFER	8)	<b>Operating Licence Number:</b> LGKZN1203000487
9)		hicle Type:		10)	1 X 15 (SEATED) + 0 (STANDING)
<u> </u>		gion: NING			
12.1			E CORNER OF NGQWELE ROAD AND UKHO O ROAD NO.1103, LEFT INTO ROAD NO.12		OAD (UMLAZI STATION), ALONG NGQWELE ND PROCEED TO EZINDONGENI.
12.2		LEFT INTO ROAD NO	RNER OF NGQWELE ROAD AND UKHOZI R ) MANGOSUTHU HIGHWAY, RIGHT INTO R 1403, LEFT INTOPHILA NDWANDWE ROAD ) TO EZINDONGENI.		
12.3		ROAD, IN1 MAPHUTH MAPHITHA	O ROAD NO.1103, RIGHT INTO MABHUDU A ROAD, AND RETURN ALONG MAPHITHA A ROAD, AND RETURN ALONG MAPHUTHA A ROAD, RIGHT INTO ROAD NO.1103, LEFT	ROAE ROAI ROAI	OAD (UMLAZI STATION), ALONG NGQWELE D, LEFT INTO MQANGALA ROAD, RIGHT INTO D, LEFT INTO MQANGALA ROAD, RIGHT INTO D, LEFT INTO MQANGALA ROAD, RIGHT INTO ROAD NO.1204 AND PROCEED TO
12.4			PROVED TAXI RANK IN UMLAZI (M.N.R. UM -NATAL ONLY. NO PICKING UP OR SETTIN		WEST) TO POINTS WITHIN THE PROVINCE OF WN OF PASSENGERS EN ROUTE.
12.5		INTO MAN	CORNER NGQWELE ROAD AND UKHOZI RC GOSUTHU HIGHWAY, AND PROCEED TO ( (EZINDONGENI).		JMLAZI STATION), ALONG UKHOZI ROAD, LEFT ER OF ROAD 1202 AND MANGOSUTHU
12.6		ROAD, RIC	GHT INTO MANGOSUTHU HIGHWAY, LEFT	INTO	OAD (UMLAZI STATION), ALONG NGQWELE JOSIAH DLAMINI ROAD, INTO ROAD NO.1102, GHWAY AND PROCEED TO EZINDONGENI.
12.7	7 FROM THE CORNER OF NGQWELE ROAD AND UKHOZI ROAD (UMLAZI STATION), ALONG UKHOZI ROAD, RIGHT INTO MANGOSUTHU HIGHWAY, LEFT INTO JOSIAH DLAMINI ROAD, RIGHT INTO MPEVU ROAD, LEFT INTOROAD NO.108075 AND RETURN, LEFT INTO MPEVU ROAD, LEFT INTO SCQALABA AVENUE, RIGHT INTO MPEVU ROAD, RIGHT INTO ROAD NO.1002, LEFT INTO ROAD NO.1103, RIGHT INTO MANGOSUTHU HIGHWAY AND PROCEED EZINDONGENI.				
12.8		ROAD, LE		INTO	OAD (UMLAZI STATION), ALONG NGQWELE ROAD NO.1403, INTO ROAD NO.1203, RIGHT
12.9		LEFT INTO		AD NO	(UMLAZI STATION), ALONG NGQWELE ROAD, O. 403, RIGHT INTO VENI YENI ROAD, RIGHT JTHU HIGHWAY.

	transport         Department:         Transport         Province of KwaZulu-Natal	<b>GAZETTE</b> LGKZNG14-2017-JUL REGION: ALL
12.10	FROM ALL THE ROUTES (1-) ABOVE INTO MANGOSUTHU HIGHWAY THEN: (A) EMAWELENI LEFT INTO ROAD NO. 2003 AND PROCEED TO EMALWENI AND RETURN TO ANY OF THE ROUTES ABOVE.	UMLAZI STATION ALONG
	(B) UMSHIYENI HOSPITAL LEFT INTO ROAD LEADING TO EMSHIYENI HOSPITAL DROPPING OFF AND F AND RETURN TO UMLAZI STATION ALONG ANY OF THE ROUTES.	PICKING UP PASSENGERS
	(C) EZIMBUZINI TAXI RANK: RIGHT INTO VENI YENI ROAD, INTO ROAD NO 12, INTO OLD SOUTH COAST STATION TO DROP OFF PASSENGERS AND RETURN ALONG OLD SOUTH CO 12 AND PROCEED TO EZIMBUZINI TAXI RANK.	
	RETURN: FROM EZIMBUZINI TAXI RANK, INTO ROAD NO 12 INTO VENI YENI, MANGOS PROCEED ALONG ANY ROUTES (1-9) ABOVE.	UTHU HIGHWAY AND
12.11	UMLAZI TO PINETOWN.	
	11.1- VIA NEW GERMANY.	
	MANGOSUTHU HIGHWAY, N2 FREEWAY, N3 (WESTERN FREEWAY), M13, LE RAMP RIGHT INTO STAPLETON ROAD, LEFT INTO OLD MAIN ROAD, RIGHT I INTO SHEPSTONE ROAD, RIGHT INTO CROMPTON STREET, RIGHT INTO HIL TO TAXI RANK.	NTO ESKIM ROAD, LEFT
	11.2- OLD MAIN ROAD.	
	MANGOSUTHU HIGHWAY, N2 FREEWAY, N3 WESTERN FREEWAY, M13 LEFT RAMP RIGHT INTO STAPLETON ROAD, LEFT INTO OLD MAIN ROAD, LEFT IN RIGHT INTO HILL STREET AND PROCEED TO TAXI RANK.	
	11.3- WESTMEAD.	
	MANGOSUTHU HIGHWAY, N2 FREEWAY, N3 WESTERN FREEWAY, RIGHT IN INTO WESTMEAD ROAD, RIGHT INTO ALBERT ROAD, LEFT INTO ALEXANDE TRAFFORD ROAD, RIGHT INTO GILLITS ROAD, LEFT INTO RICHMOND ROAD RIGHT INTO CROMPTON STREET, RIGHT INTO HILL STREET AND PROCEED	R ROAD, LEFT INTO , INTO OLD MAIN ROAD,



		<b>transport</b> Department: Transport <b>Province of KwaZulu-Na</b>		GAZETTE LGKZNG14-2017-JUL REGION: ALL
12.13	FROM AL	L THE ROUTES (1 – 9) AB	OVE INTO MANGOSUTHU HIGHWAY	THEN.
		MAWELENI: LEFT INTO RO STATION ALONG ANY O	OAD NO. 2003 AND PROCEED TO EN F THE ROUTES ABOVE.	MAWELENI AND RETURN TO
			ET INTO A ROAD LEADING TO EMSH ND RETURN TO UMLAZI STATION AI	
	COAST F	ROAD, TO REUNION STAT	GHT INTO VENI YENI ROAD, INTO R ION TO DROP OFF PASSENGERS AN AND PROCEED TO EZIMBUZINI TA>	ND RETURN ALONG OLD SOUTH
	RETU	RN.		
		ZIMBUZINI TAXI RANK, INT D ALONG ANY OF ROUTE	TO ROAD NO. 12 INTO VENI YENI, MA ES (1-9) ABOVE.	ANGOSUTHU HIGHWAY AND
		MLAZI TO DURBAN: STREET NORTH TAXI RAN	IK: INTO THE M4, RIGHT INTO WEST	STREET, FIELD STREET, PINE
	STREET,		NK: INTO M4, LEFT INTO MOORE RO ET, PINE, RUSSEL, LEOPOLD ROAD	
	(III) POIN SHEPST	T ROAD: WEST STREET, I ONE STREET, LEFT INTO	RIGHT INTO POINT ROAD, RIGHT IN PINE STREET TO PINE STREET OR	TO BAY TERRACE, RIGHT INTO UNIVERSITY AVENUE TAXI RANK.
	SOUTH ( ROAD, R COAST F	COAST ROAD, INTO EDWI IGHT INTO SYDNEY ROAL	THERN FREEWAY), LEFT EDWIN SW IN SWALES VC DRIVE, INTO UMBILC D / WILLIAMS ROAD TO DALTON TAX YDON ROAD, LEFT INTO MOORE RC AD TAXI RANK.	) ROAD, GALE STREET, MOORE (I RANK. ALTERNATIVELY SOUTH
	INTO PEI INTO MO	RWOOD VIA MONTCLAIR NDLEBURY ROAD, RIGHT NTCLAIR ROAD, RIGHT IN	– MANGOSUTHU HIGHWAY, LEFT O INTO LEISCESTER ROAD, LEFT INT ITO WOOD ROAD, INTO ROLAND CH TH COAST ROAD, MANGOSUTHU HIG	O KENYON HOWDEN ROAD, RIGHT IAPMAN DRIVE, RIGHT INTO
			HIGHWAY, OLD SOUTH COAST ROAN ALONG SOUTH COAST ROAD, RIG	
			OF PASSENGERS WITHIN THE MONT HING SOUTH COAST ROAD.	CLAIR AREA FROM ENTERING
	(VI) JACC	DBS:		
	DÚRANT. CHAMBE	A ROAD, LEFT INTO LANS	(SOUTHERN FREEWAY), HIMALAYA DOWNE ROAD, RIGHT INTO LERWIG BLUFF ROAD, LEFT INTO SOUTH CO	CK ROAD, LEFT INTO
	(B).JACO	BS VIA WERNA- MANGOS	SUTHU HIGHWAY, SOUTH COAST RO YAS ROAD AND CONTINUE AS PER	

		<b>transport</b> Department: Transport Province of KwaZulu-Nata	I	GAZETTE LGKZNG14-2017-JUL REGION: ALL
12.14	M.N.R. UN	ILAZI WEST TAXI ASSOCIA	TION.	
	DURBAN	METRO-DURBAN METRO.		
	ROAD, LE	FT INTO ROAD NO 804, INT UTHU HIGHWAY AND PROC	ROAD AND UKHOZI ROAD (UMLAZI STATO O ZIHLAHLA ROAD, RIGHT INTO UKHOZ CEED TO CNR RD 1202 AND MANGOSU	ZI RÓAD, LEFT INTO
12.15	UMLAZI T	O DURBAN.		
		REET NORTH TAXI RANK I	NTO THE M4, RIGHT INTO WEST STREE	ET, FIELD STREET, PINE
	STREET,		INTO M4, LEFT INTO MOORE ROAD, WA EET, RUSSELL STREET, LEOPOLD ROA ANK	
	(III)POINT ROAD, IN	ROAD INTO WEST STREET	, RIGHT INTO POINT ROAD, WATERFRO BAY TERRACE, STANGER STREET, PINE	
	SOUTH C ROAD, RI COAST R	OAST ROAD, INTO ÈDWIN S GHT INTO SYDNEY ROAD/ V OAD, WISELY ROAD, MAYD DNEY ROAD, INTO DALTON	ERN FREEWAY), LEFT EDWIN SWALES SWALES VC DRIVE, INTO UMBILO ROAE WILLIAMS ROAD TO DALTON TAXI RANI ON ROAD, LEFT INTO MOORE ROAD, IN I ROAD TAXI RANK.	D, GALE STREET, MOORE K. ALTERNATIVELY SOUTH
	(À) CLAIR INTO PEN INTO MON BLAMEY I (B) CLAIF INTO SIRI	WOOD VIA MONTCLAIR - M IDLEBURY ROAD, RIGHT IN NTCLAIR ROAD, RIGHT INTO ROAD, RIGHT INTO SOUTH RWOOD – MANGOSUTHU H	ANGOSUTHU HIGHWAY, LEFT OLD SOU TO LEICESTER ROAD, LEFT INTO KENY O WOOD ROAD, INTO ROLAND CHAPMA COAST ROAD, MANGOSUTHU HIGHWA IGHWAY, OLD SOUTH COAST ROAD, SO ILONG SOUTH COAST ROAD, RIGHT IN	YON HOWDEN ROAD, RIGHT AN DRIVE, RIGHT INTO IYUMLAZI. DUTH COAST ROAD, RIGHT
		URY ROAD UNTIL REACHIN	PASSENGERS WITHIN THE MONTCLAIF IG SOUTH COAST ROAD.	RAREA FROM ENTERING
	(A). MAN	GOSUTHU HIGHWAY, M4 (S A ROAD, LEFT INTO LANSD	OUTHERN FREEWAY), HIMALAYAS RO. DWNE ROAD, RIGHT INTO LERWICK RC	
	ROAD, LE UMLAZI.	FT INTO BLUFF ROAD, LEF	T INTO SOUTH COAST ROAD OR RETU	RN ALONG SOME ROUTE TO
	(B). JACC	ONTINUE ALONG HIMALAYA	JTHU HIGHWAY, SOUTH COAST ROAD, AS ROAD AND CONTINUE AS PER ROUT	
	MANGOS RIGHT IN INTO TAR INTO BLU RIGHT IN	UTHU HIGHWAY, M4 (SOUT TO DURANTA ROAD, LEFT A ROAD, INTO RICHARSON FF ROAD (M16), AND PROC	HERN FREEWAY), HIMALAYAS OFF-RA NTO TARA ROAD, INTO GRAYS INN RO I ROAD, INTO WESELY ROAD LEFT INT EED TO SOUTH COAST ROAD LEFT IN Y AND PROCEED TO STARTING POINT	AD, AND PROCEED RIGHT D LIGHTHOUSE ROAD, LEFT TO SOUTH COAST ROAD,
	CONDITIC	ONS: NO PICKING UP OF PA	SSENGERS ALONG THE ROUTE OTHEI	R THAN THOSE D.

		<b>transport</b> Department: Transport Province of KwaZulu-Natal		GAZETTE LGKZNG14-2017-JUL REGION: ALL
1)	Application I	Number: APP0090374	2)	Gazette Number: LGKZNG14-2017-JUL
3)	Applicant: N ID NO. 54092 Association:		4)	Applicant Address: J 511 FUDU ROAD P O UMLAZI T/SHIP DURBAN KWA-ZULU NATAL 4031
5)	Existing Lice ID NO. 53061	nce Holder: SV NGOBESE 85534084	6)	<b>Existing Licence Holder Address:</b> J 511 UMLAZI T/SHIP UMLAZI, DURBAN KWA-ZULU NATAL 4031
7)	Type of appl	cation: DECEASED TRANSFER	8)	<b>Operating Licence Number:</b> LGKZN1303000536
9)	Vehicle Type	: MINIBUS	10)	1 X 15 (SEATED) + 0 (STANDING)
11)	Region: DUR	BAN CENTRAL		
12.1	DURBAN	TO REDHILL VIA ALICE STREET, RUSSE	L STREI	ET, UMGENI ROAD
12.2	DURBAN	TO REDHILL VIA ALICE STREET, RUSSE	L STREI	ET, UMGENI ROAD
12.3	STREET, NORTH C COAST R STREET, RIGHT IN THEATRE AND/OR S STOPS.2. PERMISS HAVING E CONTEMI PASSENC SUPPLIEI THAT CAI	LEFT INTO ALBERT STREET INTO UMGE OAST ROAD TO RED HILL POST OFFICE OAD, UMNGENI ROAD, SOLDIERS WAY F LEFT INTO LEOPOLD STREET, RIGHT TO TO MARKET ROAD, LEFT INTO WEST ST LANE AND PROCEED TO THE RANK 82. SET DOWN ONLY AT DESIGNATED TAXI F ENTRY OR RANKING ON PRIVATE PROF ION OF THE LANDLORD, COPY OF WHIC ENTERED INTO AN AGREEMENT WITH O PLATED BY SECTION 88 (2) (B) OF ACT 2. SERS ON SUCH ROUTE IS NOT PERMITT	NI ROAI PICK UI RIGHT IN WARW REET, L CONDIT RANKS ( PERTY IS H MUST THER OI 2 OF 200 ED. A CO ED. A CO ER ON -S	IONS: 1. PASSENGERS MAY BE PICKED UP OR TAXI STOPS, WHICH SHALL EXCLUDE BUS S NOT PERMITTED WITHOUT THE WRITTEN BE SUPPLIED TO THE BOARD.3. WITHOUT PERATORS ON A COMMON ROUTE, AS 00, THE PICKING UP OR SETTING OF OPY OF SUCH AGREEMENT MUST BE STREET OR ON-STREET, ONLY THE TAXIS EA MAY OCCUPY THE RANK. EXCESS

			<b>transport</b> Department: Transport Province of KwaZulu-Natal			GAZETTE LGKZNG14-2017-JUL REGION: ALL
·	Ар	plication N	lumber: APP0090375	2)	Gazette Number: LGP	KZNG14-2017-JUL
<b>'</b>	ID I	NO. 54092	0 NGOBESE 50554084 M.N.R (UMLAZI WEST) TAXI ASSOCIATION	4)	Applicant Address: J511 FUDU ROAD P O UMLAZIT/SHIP DURBAN KWA-ZULU NATAL 4066	
		isting Lice NO. 530618	nce Holder: SV NGOBESE 85534084	6)	Existing Licence Hold J 511 UMLAZI T/SHIP UMLAZI, DURBAN KWA-ZULU NATAL 4031	
7)	Ту	pe of appli	cation: DECEASED TRANSFER	8)	Operating Licence No LGKZN1203000240	umber:
		hicle Type		10)	1 X 15 (SEATED) + 0	(STANDING)
<u> </u>		gion: NING				
12.1			E CORNER OF NGQWELE ROAD AND UKHO TO ROAD NO.1103, LEFT INTO ROAD NO.12			
12.2		LEFT INTO ROAD NO	RNER OF NGQWELE ROAD AND UKHOZI R MANGOSUTHU HIGHWAY, RIGHT INTO R 1403, LEFT INTOPHILA NDWANDWE ROAD TO EZINDONGENI.	OAD N	0.1204, LEFT INTO R	OAD NO.1203, INTO
12.3		ROAD, INT MAPHUTH MAPHITHA	E CORNER OF NGQWELE ROAD AND UKHO FO ROAD NO.1103, RIGHT INTO MABHUDU IA ROAD, AND RETURN ALONG MAPHITHA A ROAD, AND RETURN ALONG MAPHUTHA A ROAD, RIGHT INTO ROAD NO.1103, LEFT GENI.	ROAD ROAD ROAD	), LEFT INTO MQANGA ), LEFT INTO MQANGA ), LEFT INTO MQANGA	ALA ROAD, RIGHT INTO ALA ROAD, RIGHT INTO ALA ROAD, RIGHT INTO
12.4			PROVED TAXI RANK IN UMLAZI (M.N.R. UM I-NATAL ONLY. NO PICKING UP OR SETTIN			
12.5		INTO MAN	CORNER NGQWELE ROAD AND UKHOZI RC IGOSUTHU HIGHWAY, AND PROCEED TO ( (EZINDONGENI).	DAD (L CORN	JMLAZI STATION), ALC ER OF ROAD 1202 AN	DNG UKHOZI ROAD, LEFT D MANGOSUTHU
12.6		ROAD, RIO	E CORNER OF NGQWELE ROAD AND UKH( GHT INTO MANGOSUTHU HIGHWAY, LEFT ) ROAD NO.1103, RIGHT INTO MANGOSUTI	INTO	JOSIÀH DLAMINI ROA	D, INTO ROAD NO.1102,
12.7	FROM THE CORNER OF NGQWELE ROAD AND UKHOZI ROAD (UMLAZI STATION), ALONG UKHOZI ROAD, RIGHT INTO MANGOSUTHU HIGHWAY, LEFT INTO JOSIAH DLAMINI ROAD, RIGHT INTO MPEVU ROAD, LEFT INTOROAD NO.108075 AND RETURN, LEFT INTO MPEVU ROAD, LEFT INTO SCQALABA AVENUE, RIGHT INTO MPEVU ROAD, RIGHT INTO ROAD NO.1002, LEFT INTO ROAD NO.1103, RIGHT INTO MANGOSUTHU HIGHWAY AND PROCEED EZINDONGENI.					
12.8	FROM THE CORNER OF NGQWELE ROAD AND UKHOZI ROAD (UMLAZI STATION), ALONG NGQWELE ROAD, LEFT INTO MANGOSUTHU HIGHWAY, RIGHT INTO ROAD NO.1403, INTO ROAD NO.1203, RIGHT INTO ROAD NO.1204 AND PROCEED TO EZINDONGENI.					
12.9		LEFT INTO	RNER OF NGQWELE ROAD AND UKHOZI R MNAGOSUTHU HIGHWAY, LEFT INTO RO OMON MAHLANGU ROAD, LEFT INTO MAN	AD NO	D. 403, RIGHT INTŐ VE	

	<b>transport</b> Department:         Transport         Province of KwaZulu-Natal	<b>GAZETTE</b> LGKZNG14-2017-JUL REGION: ALL
12.10	FROM ALL THE ROUTES (1-) ABOVE INTO MANGOSUTHU HIGHWAY THEN: (A) EMAWELENI LEFT INTO ROAD NO. 2003 AND PROCEED TO EMALWENI AND RETURN TO ANY OF THE ROUTES ABOVE.	UMLAZI STATION ALONG
	(B) UMSHIYENI HOSPITAL LEFT INTO ROAD LEADING TO EMSHIYENI HOSPITAL DROPPING OFF AND AND RETURN TO UMLAZI STATION ALONG ANY OF THE ROUTES.	PICKING UP PASSENGERS
	(C) EZIMBUZINI TAXI RANK: RIGHT INTO VENI YENI ROAD, INTO ROAD NO 12, INTO OLD SOUTH COAST STATION TO DROP OFF PASSENGERS AND RETURN ALONG OLD SOUTH C 12 AND PROCEED TO EZIMBUZINI TAXI RANK.	
	RETURN: FROM EZIMBUZINI TAXI RANK, INTO ROAD NO 12 INTO VENI YENI, MANGO PROCEED ALONG ANY ROUTES (1-9) ABOVE.	SUTHU HIGHWAY AND
12.11	UMLAZI TO PINETOWN.	
	11.1- VIA NEW GERMANY.	
	MANGOSUTHU HIGHWAY, N2 FREEWAY, N3 (WESTERN FREEWAY), M13, L RAMP RIGHT INTO STAPLETON ROAD, LEFT INTO OLD MAIN ROAD, RIGHT INTO SHEPSTONE ROAD, RIGHT INTO CROMPTON STREET, RIGHT INTO H TO TAXI RANK.	INTO ESKIM ROAD, LEFT
	11.2- OLD MAIN ROAD.	
	MANGOSUTHU HIGHWAY, N2 FREEWAY, N3 WESTERN FREEWAY, M13 LEF RAMP RIGHT INTO STAPLETON ROAD, LEFT INTO OLD MAIN ROAD, LEFT II RIGHT INTO HILL STREET AND PROCEED TO TAXI RANK.	
	11.3- WESTMEAD.	
	MANGOSUTHU HIGHWAY, N2 FREEWAY, N3 WESTERN FREEWAY, RIGHT II INTO WESTMEAD ROAD, RIGHT INTO ALBERT ROAD, LEFT INTO ALEXANDI TRAFFORD ROAD, RIGHT INTO GILLITS ROAD, LEFT INTO RICHMOND ROA RIGHT INTO CROMPTON STREET, RIGHT INTO HILL STREET AND PROCEE	ER ROAD, LEFT INTO D, INTO OLD MAIN ROAD,



		<b>transport</b> Department: Transport <b>Province of KwaZulu</b>	-Natal		GAZETTE LGKZNG14-2017-JUL REGION: ALL
12.13	FROM AL	L THE ROUTES (1 – 9)	ABOVE INTO MANGC	SUTHU HIGHWAY THEN.	
			O ROAD NO. 2003 AND OF THE ROUTES AB	PROCEED TO EMAWELE OVE.	ENI AND RETURN TO
				EADING TO EMSHIYENI H /ILAZI STATION ALONG A	OSPITAL DROPPING OFF NY OF THE ROUTES
	COAST R	OAD, TO REUNION ST	ATION TO DROP OFF	NI ROAD, INTO ROAD NC PASSENGERS AND RETI D EZIMBUZINI TAXI RANK	JRN ALONG OLD SOUTH
	RETUR	RN.			
		IMBUZINI TAXI RANK, D ALONG ANY OF RO		TO VENI YENI, MANGOSU	JTHU HIGHWAY AND
		/ILAZI TO DURBAN: TREET NORTH TAXI F	RANK: INTO THE M4, R	IGHT INTO WEST STREE	T, FIELD STREET, PINE
	STREET,			INTO MOORE ROAD, WA LEOPOLD ROAD, MARKE	
				ROAD, RIGHT INTO BAY PINE STREET OR UNIVER	TERRACE, RIGHT INTO SITY AVENUE TAXI RANK.
	SOUTH C ROAD, RI COAST R	COAST ROAD, INTO EI GHT INTO SYDNEY R	DWIN SWALES VC DR DAD / WILLIAMS ROAL MAYDON ROAD, LEFT	, LEFT EDWIN SWALES O IVE, INTO UMBILO ROAD, D TO DALTON TAXI RANK INTO MOORE ROAD, INT	GALE STREET, MOORE ALTERNATIVELY SOUTH
	ÎNTO PEN INTO MOI	RWOOD VIA MONTCLA IDLEBURY ROAD, RIG NTCLAIR ROAD, RIGH	HT INTO LEISCESTER T INTO WOOD ROAD,	IIGHWAY, LEFT OLD SOU R ROAD, LEFT INTO KENY INTO ROLAND CHAPMAN MANGOSUTHU HIGHWAY	ON HOWDEN ROAD, RIGHT
					ITH COAST ROAD, RIGHT MANGOSUTHU HIGHWAY
			P OF PASSENGERS W ACHING SOUTH COAS	/ITHIN THE MONTCLAIR A ST ROAD.	AREA FROM ENTERING
	(VI) JACO	BS:			
	DÚRANTA CHAMBEI	A ROAD, LEFT INTO L	ANSÒOWNE ROAD, RI	EWAY), HIMALAYAS ROAE GHT INTO LERWICK ROA T INTO SOUTH COAST RO	
	(B).JACO	BS VIA WERNA- MANO		SOUTH COAST ROAD, RIC ONTINUE AS PER ROUTE	

		<b>transport</b> Department: Transport Province of KwaZulu-Natal		GAZETTE LGKZNG14-2017-JUL REGION: ALL
12.14	M.N.R. UN	ILAZI WEST TAXI ASSOCIATIOI	۹.	
	DURBAN	METRO-DURBAN METRO.		
	ROAD, LE	EFT INTO ROAD NO 804, INTO Z UTHU HIGHWAY AND PROCEEI	D AND UKHOZI ROAD (UMLAZI STATI IHLAHLA ROAD, RIGHT INTO UKHOZI D TO CNR RD 1202 AND MANGOSUTI	RÓAD, LEFT INTO
12.15	UMLAZI T	O DURBAN.		
	(I)PINE ST	REET NORTH TAXI RANK INTO	THE M4, RIGHT INTO WEST STREET	Γ, FIELD STREET, PINE
	(II)UNIVE STREET, ROAD, UN	SOLDIERS WAY, PINE STREET NVERSITY AVENUE TAXI RANK		, MARKET ROAD, SERVICE
	RÓAD, IN AVENUE	TO SHEPSTONE STREET, BAY OR PINE STREET.	GHT INTO POINT ROAD, WATERFRO TERRACE, STANGER STREET, PINE	STREET TO UNIVERSITY
	SOUTH C ROAD, RI COAST R	OAST ROAD, INTO ÈDWIN SWA GHT INTO SYDNEY ROAD/ WILI OAD, WISELY ROAD, MAYDON DNEY ROAD, INTO DALTON RC	I FREEWAY), LEFT EDWIN SWALES ( LES VC DRIVE, INTO UMBILO ROAD, IAMS ROAD TO DALTON TAXI RANK. ROAD, LEFT INTO MOORE ROAD, INT AD TAXI RANK.	GALE STREET, MOORE ALTERNATIVELY SOUTH
	(À) CLAIR INTO PEN INTO MON BLAMEY I (B) CLAIF INTO SIRI	WOOD VIA MONTCLAIR - MANG IDLEBURY ROAD, RIGHT INTO NTCLAIR ROAD, RIGHT INTO W ROAD, RIGHT INTO SOUTH CO/ RWOOD – MANGOSUTHU HIGH	GOSUTHU HIGHWAY, LEFT OLD SOU LEICESTER ROAD, LEFT INTO KENYO OOD ROAD, INTO ROLAND CHAPMAN AST ROAD, MANGOSUTHU HIGHWAY WAY, OLD SOUTH COAST ROAD, SOU NG SOUTH COAST ROAD, RIGHT INTO	ON HOWDEN ROÁD, RIGHT N DRIVE, RIGHT INTO (UMLAZI. UTH COAST ROAD, RIGHT
		URY ROAD UNTIL REACHING S	SENGERS WITHIN THE MONTCLAIR A SOUTH COAST ROAD.	AREA FROM ENTERING
	(A). MAN	GOSUTHU HIGHWAY, M4 (SOU <sup>*</sup> A ROAD, LEFT INTO LANSDOWN	THERN FREEWAY), HIMALAYAS ROA NE ROAD, RIGHT INTO LERWICK ROA	
	ROAD, LE UMLAZI.	FT INTO BLUFF ROAD, LEFT IN	TO SOUTH COAST ROAD OR RETUR	N ALONG SOME ROUTE TO
	(B). JACC	ONTINUE ALONG HIMALAYAS R	J HIGHWAY, SOUTH COAST ROAD, R OAD AND CONTINUE AS PER ROUTE	
	MANGOS RIGHT IN INTO TAR INTO BLU RIGHT IN	UTHU HIGHWAY, M4 (SOUTHEF TO DURANTA ROAD, LEFT INTO A ROAD, INTO RICHARSON RC FF ROAD (M16), AND PROCEEI	RN FREEWAY), HIMALAYAS OFF-RAM O TARA ROAD, INTO GRAYS INN ROA AD, INTO WESELY ROAD LEFT INTO O TO SOUTH COAST ROAD LEFT INTO ND PROCEED TO STARTING POINT A	D, AND PROCEED RIGHT LIGHTHOUSE ROAD, LEFT O SOUTH COAST ROAD,
	CONDITIC	NS: NO PICKING UP OF PASSE	INGERS ALONG THE ROUTE OTHER	THAN THOSE D.

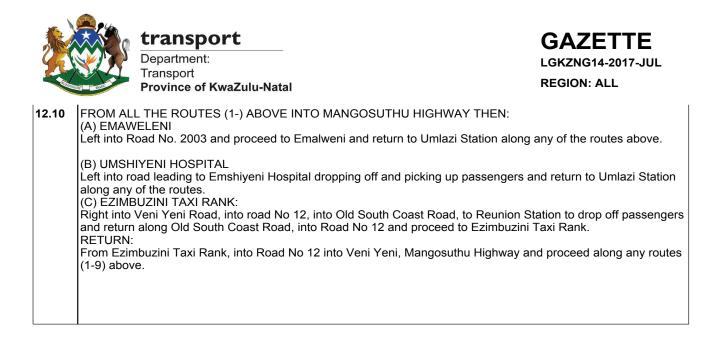
		<b>transport</b> Department: Transport <b>Province of KwaZulu-Natal</b>		<b>GAZETTE</b> LGKZNG14-2017-JUL REGION: ALL
1)	Application I	Number: APP0090377	2)	Gazette Number: LGKZNG14-2017-JUL
3)	Applicant: H ID NO. 77110 Association:		4)	Applicant Address: PO BOX 837 DUNDEE KWAZULU-NATAL
				3000
5)	Existing Lice	ence Holder: NOT APPLICABLE APPLICABLE	6)	Existing Licence Holder Address: NOT APPLICABLE
7)	Type of appl	ication: NEW OPERATING LICENCE	8)	<b>Operating Licence Number:</b> LGKZN0103000060
9)	Vehicle Type	: MINIBUS	10)	1 X 15 (SEATED) + 0 (STANDING)
11)	Region: AMA	JUBA		
12.1	FROM DA	AUSER TO DUNDEE: NNHAUSER TAXI RANK PASS STEELDRIF ROAD TO DUNDEE TAXI RANK AND RETU	-	D PASS HATTINGSPRUIT ENTER DUNDEE ON
12.2	FROM ME	E TO DANNHAUSER BABANE TAXI RANK TO DANNHAUSER EN FT PASS ANNIEVILLE T-JUNCTION PROCI		FEELDRIFT TURN LEFT PASS HILLTOP FARM
12.3		NNHAUSER TAXI PROCEED ENTER N11, FT, PROCEED ENTER ON ALLEN STREET		RIGHT PASS BALLENGEICH PASS KILBARCHEN XI RANK AND RETURN.
12.4			-	REET TO N11 TURN LEFT PASS SUNSET DAD TUIRN LEFT TO TAXI RANK AND RETURN.
12.5	LUFORE COLENSO PIETERM	ENTER LADYSMITH TURN LEFT PROCEE D PASS ESTCOURT ON ULTRA CITY PASS	d to Pi S Mooi	
12.6		'ANYADU TAXI RANK TO DUNDEE PASS S TO TAXI RANK.	SHONG	WE NEW MINE ENTERS DUNDEE WILSONS
12.7	FROM AP	LE TO DANNHAUSER PROVED TAX RANK AT ANNIVILLE RIGHT D TO DANNHAUSER TAXI RANK AND RET		HILLTOP FARM, RIGHT INTO STEELFIELD AND
12.8		JSER TO VRYHEID FROM DANNHAUSER TAXI RANK AND RETURN.	PASSE	S DUNDEE, PASS TAY SIDE, STRAIGHT TO
12.9		'ANYADU, TURN LEFT PROCEEDING TO H JSER, TURN LEFT TO THE RANK AND RE		
12.1	.10 FROM KILKILLIE PASS ANNIVILLE, PASS HILLTOP, TURN RIGHT TO ENTER MAIN RAOD TO DANNHAUSER, TURN LEFT TO DANNHAUSER STRAIGHT TO PASS RANK AND RETURN ALONG THE SAME ROUTE.			

-

			<b>transport</b> Department: Transport Province of KwaZulu-Natal		GAZETTE LGKZNG14-2017-JUL REGION: ALL	
1)	Ар	plication N	lumber: APP0090381	2)	Gazette Number: LGKZNG14-2017-JUL	
	ID I Ass	NO. 53060	<sup>F</sup> MBENSE 10443089 NQUTHU DISTRICT PIONEERS TAXI	4)	Applicant Address: P.O BOX 345 NQUTHU 3135	
	Existing Licence Holder: D MBENSE ID NO. 5211225533080			6)	Existing Licence Holder Address: 1774 MOGO STREET OLIEVENHOUTBOSCH EXT 13 TSHWANE GAUTENG 0175	
7)	Тур	be of appli	cation: DECEASED TRANSFER	8)	Operating Licence Number: LKNKZN018415	
9)	Veł	hicle Type	: NOT AVAILABLE	10)	1 X 15 (SEATED) + 0 (STANDING)	
11)	Reg	gion: UMZ	INYATHI			
12.1		ROUTE 4	UTHU TO EMPANGENI			
					o to Nkwalini along R66 at Kwalini turn left into and mpangeni Taxi Rank and return the forward route	
12.2		From Nqut proceed to			lood River,into R34(p41),into R37,left into N11 and t and right to Newcastle Taxi rank return to Nquthu	
12.3		ROUTE 7. FROM NQ	UTHU TO VRYHEID			
	From Nquthu into and along P54,turn off at Masondo Crossing which becomes R9,proceed along Mondlo/Gobinsimbi which becomes r14 and proceed to juction of Vryheid and Melmoth Roads which becomes R43 and proceed to Utrecht Street in Vryheid.at the first robot,turn right and short left Vryheid Taxi Rank and return along the forward route in reverse.					
		RESTRIC	FIONS: FED FROM PICKING UP OR SETTING DOWI	ΝΑΤΝ	MONDLO EITHER WAY.	
12.4		ROUTE 8. FROM NQUTHU TO NKANDLA From Nquthu Taxi Rank into and along R68 to Fortlouis,into and along P50-3 straight to Nkandla Taxi Rank and return along the forward route in reverse.				

		<b>transport</b> Department: Transport Province of KwaZulu-Natal	GAZETTE LGKZNG14-2017-JUL REGION: ALL
12.5	ROUTE 00 CONDITIC	) DNS/RESTRICTIONS	
	1. Passen Bus Stops	gers may be picked up and / or set down only designated Taxi Ranks or Ta	axi Stops, which shall exclude
		nbound trip to Durban, Pietermaritzburg, Empangeni, Newcastle, Vryheid, purg no passengers may be picked up enroute from leaving the magisteria n rank.	
	3. On the r	return trip to Nquthu, no passengers may be set down until reaching the M	agisterial District of Nquthu.
		ranking on private property is not permitted without the written of the landlord, a copy of which must be supplied to the Board before upl	ifting the operating licence
	Section 88	having entered into an agreement with the other operators on a common ( c (2) (b) of Act 22 of 2000, picking up or setting down of passengers on suc ch agreement must be supplied to the Board.	
		s, whether on-street or off-street, only the taxis that can be accommodated e rank, excess vehicles must hold elsewhere at designated holding arrears	
		ermits or letters of authority must be produced when uplifting, in respect of particular major towns and cities and in particular in respect of inter-provir	
	8. The veh	icle must be covered by motor vehicle insurance as well as personal liabili	ity insurance.
	allocated in caused con	cation of any route or portion of he route is subject to the condition that ha n good faith and such route will be invalid should it transpire that the route nflict due to it having been approved based on incorrect or false informatic an error. In such instance the operating licence must be returned to the Bo	or portion thereof will, or has on supplied to the Board, or as

			<b>transport</b> Department: Transport Province of KwaZulu-Natal			GAZETTE LGKZNG14-2017-JUL REGION: ALL
1)	Ар	plication N	Number: APP0090383	2)	Gazette Number: LG	KZNG14-2017-JUL
	ID	NO. 54092	D NGOBESE 50554084 M.N.R (UMLAZI WEST) TAXI ASSOCIATION	4)	Applicant Address: J 511 FUDU ROAD P O UMLAZI T/SHIP DURBAN KWA-ZULU NATAL 4066	
		isting Lice NO. 53061	nce Holder: SV NGOBESE 85534084	6)	Existing Licence Hol D 1585 UMLAZI TOW UMLAZI KWAZULU-NATAL KWA-ZULU NATAL 4031	
7)	Ту	pe of appli	cation: DECEASED TRANSFER	8)	Operating Licence N	umber: LKNKZN018292
			: NOT AVAILABLE	10)	1 X 13 (SEATED) + 0	(STANDING)
11) 12.1	Reg	gion: NING	ED ROUTES			
12.2		into Zihlah Mangosuth Route 2	corner of Nqewele Road and Ukhozi Road (Um la Road, Right into Ukhozi Road, left into Mang nu Highway (Ezindongeni).	gosuth	u Highway and proceed	to cnr rd 1202 and
			er Ngqwele Road and Ukhozi Road (Umlazi S and proceed to corner of road 1202 and Mango			
12.3		Mangosuth	he corner of Ngqwele Road and Ukhozi Road( nu Highway, left into Josiah Dlamini Road, into nu Highway and proceed to Ezindongeni.			
12.4		Mangosuth left into Mp	he corner of Ngqwele Road and Ukhozi Road( nu Highway, left into Josiah Dlamini Road, righ pevu Road, left into Scqalaba Avenue, right into ight into Mangosuthu Highway and proceed Ez	t into I o Mpe <sup>,</sup>	Mpevu Road, left intoRo vu Road, right into Road	ad no.108075 and return,
12.5			e corner of Ngqwele Road and Ukhozi Road(U oad no.1204 and proceed to Ezindongeni.	Imlazi	Station), along Ngqwele	e Road, into Road no.1103,
12.6			e corner of Ngqwele Road and Ukhozi Road (l nu Highway, right into Road no.1403, into Road ni			
12.7		6. From corner of Ngqwele Road and Ukhozi Road (Umlazi Station), along Ngqwele Road, left into Mangosuthu Highway, right into Road no.1204, left into Road no.1203, into road no.1403, left intoPhila Ndwandwe Road, left into Mangosuthu Highway and proceed to Ezindongeni.				
12.8		8. From the corner of Ngqwele Road and Ukhozi Road (Umlazi Station), along Ngqwele Road, into Road No.1103, right into Mabhudu Road, left into Mqangala Road, right into Maphutha Road, and return along Maphitha Road, left into Mqangala Road, right into Mqangala Road, and return along Maphutha Road, left into Mqangala Road, right into Road No.1103, left into Mqangala Road, right into Road No.1103, left into Maphutha Road, left into Mqangala Road, right into Road No.1204 and proceed to Ezindongeni.				
12.9	9. From corner of Ngqwele Road and Ukhozi Road (Umlazi Station), along Ngqwele Road, left intoMnagosuthu Highway, left into Road No. 403, right into Veni Yeni Road, right into Solomon Mahlangu Road, left into Mangosuthu Highway.					



	<b>transport</b> Department: Transport	GAZETTE LGKZNG14-2017-JUL
ALLINE SALINE	Province of KwaZulu-Natal	REGION: ALL
-	ଥା TO DURBAN reet North Taxi Rank into the M4, right into Wes	st Street, Field Street, Pine Street
	sity Avenue Taxi Rank into M4, left into Moore F Issell Street, Leopold Road, Market Road, Serv	Road, Warwick Avenue, Alice Street, Soldiers Way, Pi rice Road, University Avenue Taxi Rank
Bay Terra (iv) Daltor Edwin Sw Dalton Ta	ice, Stanger Street, Pine Street to University Au n Taxi Rank: M4 (Southern Freeway), left Edwir rales VC Drive, into Umbilo Road, Gale Street,	n Swales off -ramp, right into South Coast Road, into Moore Road, right into Sydney Road/ Williams Road to ly Road, Maydon Road, left into Moore Road, into
into Leice	ood via Montclair - Mangosuthu Highway, left C	Did South Coast Road, left into Pendlebury Road, right t into Montclair Road, right into Wood Road, into Rolar Coast Road, Mangosuthu HighwayUmlazi
return alo	ng South Coast Road, right into Mangosuthu H	VITHIN THE MONTCLAIR AREA FROM ENTERING
(vi) Jacob	s:	
Duranta R Road, left (b). Jacol	gosuthu Highway, M4 (Southern Freeway), Him Road, left into Lansdowne Road, right into Lerw into Bluff Road, left into South Coast Road or r bs via Werna- Mangosuthu Highway, South Co s Road and continue as per route (a) above.	ick Road, left into Chamberlain
left into Ta Road left	thu Highway, M4 (Southern Freeway), Himalaya ara Road, into Grays Inn Road, and proceed ri	as off-ramp into Services Road, right into Duranta Roa ght into Tara Road, into Richarson Road, into Wesely ), and proceed to South Coast Road left into South Co arting point as per the forward route in reverse.
CONDITIO FOR UML		ONG THE ROUTE OTHER THAN THOSE DESTINED
From Ezir Inanda Ro Stops and	oad (M21) to Springfield Industrial Area , droppi I turn left into Seacow Lake Road and return al	from Mangosuthu Highway into and along N2, right int ing off passengers and picking up at designated Taxi ong SeaCow Lake Road to Inanda Road (M21) at left onto N2 and return to Umlazi along the same rout
	ONS: NO PASSENGERS MAY BE PICKED UF	AT SPRINGFIELD PARK OR ALONG INANDA ROA

	<b>transport</b> Department: Transport Province of KwaZulu-Natal		<b>GAZETTE</b> LGKZNG14-2017-JUL REGION: ALL
11.1- via N Mangosut Stapleton Street, rig 11.2- Old Mangosut Road, left 11.3- Wes Mangosut right into A	New Germany hu Highway, N2 fREEWAY, n3(Wes Road, left into Old Main Road, right ht into Hill Street and proceed to Ta Main Road hu Highway, N2 Freeway, N3 West into Old Main Road, left into Cromp tmead hu Highway, N2 Freeway, N3 West Albert Road, left into Alexander Roa	intoEskim Road, left into Shepstone xi Rank ern Freeway, M13 left into Eden Road ton Street, right into Hill Street and pr ern Freeway, right into Richmond Roa d, left into Trafford Road, right into Gi	Road, right into Crompton d, off-ramp right into Stapleton roceed to Taxi Rank. ad, left into Westmead Road, llits Road, left into Richmond
ROUTE 1 M4(South- into Umbil Alternative Road, into (V) Clairwe (a) Clairwe Leiscester Chapman (b) Clairwe Mangos South Coa RESTRIC PENDLEE (Vii) Bluff Mangosut left into Ta Road left i Road righ	DA(iv)Dalton Taxi Rank ern Freeway), left Edwin Swales off o Road, Gale Street, Moore Road, i ely South Coast Road, Wesley Road o Dalton Taxi Rank. ood: bod via Montclair - Mangosuthu Hig r Road, left intop Kenyon Howden R Drive,right into Blamey Road, right bod suthu Highway, Old South Coast Ro ast Road, right into Mangosuthu Hig TION : NO PICKING UP OF PASSE BURY ROAD UNTIL REACHING SC hu Highway, M4 (Southern Freeway ara Road into Grays Inn Road and p nto Lighthouse Road left into Bluff F t into Mangosuthu Highway and pro	rramp, right into South Coast Road, ir right into Sydney Road / Williams Roa d, Maydon Road, left into Moore Road hway, left Old South Coast, left into P oad, right into Montclair Road, right ir into South Coast Road, Mangosuthu ad, South Coast Road, right into Sirda hwayUmlazi. ENGERS WITHIN THE MONTCLAIR DUTH COAST ROAD. /), Himalayas off- ramp into Services I roceed right into Tara Road,into Rich Road (M16) and proceed to South Co- ceed to Starting point as per the forward	nto Edwin Swales VC Drive, ad to Dalton Taxi Rank. d, into Williams Road / Sydney rendlebury Road, right into nto Wood Road, into Roland HighwayUmlazi ar Road, and return along ARE FROM ENTERING Road right into Duranta Road ardson Road into Weseley ast Road Left into South Coast ard route route in reverse.
		IGERS ALONG THE ROUTE OTHER	CIHAT THOSE DESTINATED
	11.1- via N Mangosutl Stapleton Street, righ 11.2- Old I Mangosutl Road, left 11.3- Wes Mangosutl right into A Road, into ROUTE 10 M4(Southe into Umbile Alternative Road, into (V) Clairwo (a) Clairwo (a) Clairwo (b) Clairwo (b) Clairwo Mangos South Coa RESTRIC PENDLEB (Vii) Bluff Mangosutl left into Ta Road left i Road right CONDITIO	Department: Transport Province of KwaZulu-Natal 11. Pinetown 11.1- via New Germany Mangosuthu Highway, N2 fREEWAY, n3(West Stapleton Road, left into Old Main Road, right Street, right into Hill Street and proceed to Ta 11.2- Old Main Road Mangosuthu Highway, N2 Freeway, N3 West Road, left into Old Main Road, left into Cromp 11.3- Westmead Mangosuthu Highway, N2 Freeway, N3 West Road, left into Old Main Road, left into Crompton ROUTE 10A(iv)Dalton Taxi Rank M4(Southern Freeway), left Edwin Swales off- into Umbilo Road, Gale Street, Moore Road, r Alternatively South Coast Road, Wesley Road Road, into Dalton Taxi Rank. (V) Clairwood: (a) Clairwood via Montclair - Mangosuthu Hig Leiscester Road, left intop Kenyon Howden R Chapman Drive,right into Blamey Road, right (b) Clairwood Mangosuthu Highway, Old South Coast Ro South Coast Road, right into Mangosuthu Hig RESTRICTION : NO PICKING UP OF PASSE PENDLEBURY ROAD UNTIL REACHING SC (Vii) Bluff Mangosuthu Highway, M4 (Southern Freeway) left into Tara Road into Grays Inn Road and p Road left into Lighthouse Road left into Bluff F Road right into Mangosuthu Highway and pro	Department: Transport Province of KwaZulu-Natal     11. Pinetown     11.1 - via New Germany     Mangosuthu Highway, N2 fREEWAY, n3(Western Freeway), M13, left into Eden R:     Stapleton Road, left into Old Main Road, right intoEskim Road, left into Shepstone     Street, right into Hill Street and proceed to Taxi Rank     11.2 - Old Main Road     Mangosuthu Highway, N2 Freeway, N3 Western Freeway, M13 left into Eden Road     Road, left into Old Main Road, left into Crompton Street, right into Hill Street and pro     The Street Road, left into Alexander Road, left into Tafford Road, right into Albert Road, left into Alexander Road, left into Trafford Road, right into GRoad, into Old Main Road, right into Crompton Street, right into Hill Street and pro     RoUTE 10A(iv)Dalton Taxi Rank     M4(Southern Freeway), left Edwin Swales off-ramp, right into South Coast Road, ir     into Umbilo Road, Gale Street, Moore Road, right into Sydney Road / Williams Roa     Alternatively South Coast Road, Wesley Road, Maydon Road, left into P     Leiscester Road, left into Kenyon Howden Road, right into Montclair Road, right in     Chapman Drive, right into Blamey Road, right into South Coast Road, right in     Chapman Drive, right into Blamey Road, right into South Coast Road, right in     Chapman Drive, right into Mangosuthu HighwayUmlazi.     RESTRICTION : NO PICKING UP OF PASSENGERS WITHIN THE MONTCLAIR     PENDLEBURY ROAD UNTIL REACHING SOUTH COAST ROAD.     (Vii) Bluff     Mangosuthu Highway, M4 (Southern Freeway), Himalayas off- ramp into Services     left into Tara Road into Grays Inn Road and proceed right into Tara Road, into Rich Road     left into Lighthouse Road left into Bluff Road (M16) and proceed to South Co     Road right into Mangosuthu Highway and proceed to Starting point as per the forw     CONDITIONS: NO PICKING UP OF PASSENGERS ALONG THE ROUTE OTHEF

		<b>transport</b> Department: Transport Province of KwaZulu-Natal	GAZETTE LGKZNG14-2017-JUL REGION: ALL
12.14	10. (A.) E Left inte	DB L THE ROUTES (1 – 9) ABOVE INTO MANGOSUTHU HIGHWAY THEN: MAWELENI: o road no. 2003 and proceed to Emaweleni and return to Umlazi Station alo outes above.	ng any
	Left inte	MSHIYENI HOSPITAL: o a road leading to Emshiyeni Hospital dropping off and picking up passeng urn to Umlazi Station along any of the routes above.	ers
	Right ir Station and pro RETUF	ZIMBUZINI TAXI RANK: nto Veni Yeni Road, into road no. 12, into Old South Coast Road, to Reunior to Drop off passengers and return along Old South Coast Road, into Road oceed to Ezimbuzini Taxi Rank. RN – From Ezimbuzini Taxi Rank, into Road no. 12 into Veni Yeni, Mangosu ay and proceed along any of routes (1-9) above.	no. 12
		MLAZI TO DURBAN: reet North Taxi Rank: Into the M4, right into West Street, Field Street, Pine \$	Street
		sity Avenue Taxi Rank: Into M4, left into Moore Road, Warwick Avenue, Alic ne, Russel, Leopold Road, Market, Service Road, University Avenue T/R.	e Street, Right into Grey
		Road: West Street, right into Point Road, right into Bay Terrace, right into Slet to Pine Street or University Avenue Taxi Rank.	hepstone Street, left into
	Edwin Swa Dalton Tax	n Taxi Rank: M4 (Southern Freeway), left Edwin Swales off-ramp, right into ales VC Drive, into Umbilo Road, Gale Street, Moore Road, Right into Sydn ki Rank. Alternatively South Coast Road, Wisely Road, Maydon Road, Left i ns Road / Sydney Road, into Dalton Road Taxi Rank.	ey Road / Williams Road to
	Pendlebur Montclair I	ood: ood via Montclair – Mangosuthu Highway, left Old South Coast Road, left in y Road, right into Leiscester Road, left into Kenyon Howden Road, Right int Road, right into Wood Road, into Roland Chapman Drive, right into Blamey It into South Coast Road, Mangosuthu Highway Umlazi.	
	return alor RESTRIC	ood – Mangosuthu Highway, Old South Coast Road, South Coast Road, rig ng South Coast Road, right into Mangosuthu Highway…Umlazi TION : NO PICKING UP OF PASSENGERS WITHIN THE MONTCLAIR AF SURY ROAD UNTIL REACHING SOUTH COAST ROAD.	
	(vi) Jacobs	5:	
	Duranta R Road, left (b). Jacob	osuthu Highway, M4 (Southern Freeway), Himalayas Road off-ramp, right in oad, left into Lansdowne Road, right into Lerwick Road, left into Chamberla into Bluff Road, left into South Coast Road or return along some route to Ur os via Werna- Mangosuthu Highway, South Coast Road, right into Himalaya s Road and continue as per route (a) above.	in nlazi.
	left into Ta Road left I	hu Highway, M4 (Southern Freeway), Himalayas off-ramp into Services Roa ara Road, into Grays Inn Road, and proceed right into Tara Road, into Richa nto Lighthouse Road, left into Bluff Road (M16), and proceed to South Coas t into Mangosuthu Highway and proceed to starting point as per the forward	arson Road, into Wesely st Road left into South Coast
	CONDITIC FOR UML	DNS: NO PICKING UP OF PASSENGERS ALONG THE ROUTE OTHER T AZI	HAN THOSE DESTINED



# transport

GAZETTE LGKZNG14-2017-JUL

**REGION: ALL** 

Transport Province of KwaZulu-Natal

#### 12.15 Route 0 CHARTER SERVICE

CHARTER SERVICE FROM APPROVED TAXI RANK IN UMLAZI (M.N.R. UMLAZI WEST) TO POINTS WITHIN THE PROVINCE OF KWAZULU-NATAL ONLY. NO PICKING UP OR SETTING DOWN OF PASSENGERS EN ROUTE.

		transport         Department:         Transport         Province of KwaZulu-Natal		GAZETTE LGKZNG14-2017-JUL REGION: ALL
1)	Applicatio	n Number: APP0090386	2)	Gazette Number: LGKZNG14-2017-JUL
3)	ID NO. 730	MP SOSIBO 02015412086 on: CITY SERVICE TAXI ASSOCIATION	4)	Applicant Address: P O BOX 41017 ELANDSKOP PIETERMARTIZBURG KWA-ZULU NATAL
				3226
5)		<b>icence Holder:</b> NOT APPLICABLE T APPLICABLE	6)	Existing Licence Holder Address: NOT APPLICABLE
7)		pplication: RENEWAL AND COV AND E IN CARRYING CAPACITY	8)	Operating Licence Number: LKNKZN0113837
9)	Vehicle Ty	vpe: MINIBUS	10)	1 X 22 (SEATED) + 0 (STANDING)
11)	Region: U	MGUNGUNDLOVU		
12.1	ROUTE	1 CLARENDON		
	FROM VIA: VII BOSHO TO (DE OUTBO FROM VIA: CO VILLER TO (DE	OFF, CHURCH, OLD MARKET. STINATION): CITY TERMINAL-BUS/TAXI SI DUND(RETURN) (ORIGIN); CITY TERMINAL-BUS/TAXI SER\ DMMERCIAL, LONGMARKET, OLD MARKE <sup></sup>	I, ROBER ERVICE (I /ICE (KPC T, CHURC	TS, CHAPLR, BERG, RETIEF, PIETERMARITZ, KPC0003) C0003) CH, OTTO, PIETERMARITZ, CHAPLE, ROBERTS,
12.2	ROUTE	2 WEMBLEY		
	FROM VIA: OL RETIEF TO (DE OTUBC FROM VIA: CO HOWIC	ND (FORWARD) (ORIGIN): HOWICK ROAD-ATHLONE SCHO - HOWICK, LINK, DUINCAN, McKENZIE, MC -, PIETERMARITZ, BOSHOFF, CHURCH, OI (STINATION): CITY TERMINAL-BUS/TAXI SI (ORIGIN): CITY TERMINAL-BUS/TAXI SERV OMMERCIAL, LONGMARKET, OLD MARKET K, WEMBLEY TERRACE, TAUNTON, HOW (STINATION): HOWICK ROAD, ATHLONE S	)ntgome LD Mark Ervice (F /Ice (KPC T, Churc Ick	ERY, HENDERSON, HOWICK, VICTORIA, ET. KPC0003) C0003) CH, OTTO, PIETERMARITZ, COMMERCIAL,
12.3	ROUTE	3 BISLEY		
	FROM VIA: OF RETIEF	F, PIETERMARITZ, BISHOFF, CHURCH, OL	ING EDW/	ARD, DURBAN, COMMERCIAL, LONGMARKET,
	FROM VIA: CO	DUND (RETURN) (ORIGIN): CITY TERMINAL-BUS/TAXI SER\ DMMERCIAL, DURBAN, KING EDWARD, OF (STINATION): ORIBI ROAD TERMINUS-OPF	RIBI	

		transport Department: Transport Province of KwaZulu-Natal		GAZETTE LGKZNG14-2017-JUL REGION: ALL
1)	Application	Number: APP0090388	2)	Gazette Number: LGKZNG14-2017-JUL
3)	Applicant: R ID NO. 68021 Association: O.ASSOC.		4)	<b>Applicant Address:</b> 10 DIBRVGARTH RD MEREBANK 4052
5)		ence Holder: NOT APPLICABLE APPLICABLE	6)	Existing Licence Holder Address: NOT APPLICABLE
7)	Type of appl	ication: NEW OPERATING LICENCE	8)	Operating Licence Number: LKNKZN0142831
9)	Vehicle Type		10)	1 X 15 (SEATED) + 0 (STANDING)
11)				
12.1		ED ROUTES ) / JACOBS/ PROSPECTON TAXI OWNER AS	SOCI	ATION
	ISIPINGO	TO PROSPECTON :		
	ROUTE 1			
	Main Roa Beach Ro (left or rigl Road to H Wilcox Ro	d, turn right onto Prospecton Road into Prospe ad, becoming Delta Road, left into Tiger Rocks ht), or left into Ernest Clokie, right into Mack Ro lome Affairs and return along Prospecton Road	cton a Drive bad tur d, left i	e, right into Church Lane and left into Isipingo Old ind left to Joyner Road right into Avenue East, left and right into Outer Circuit Road into Joyner Road ming left into Joyner Road and left at Prospection nto Joyner Road, becoming Jeffels Road, into Road, right into Inwabi Road, left into Thomas Lane
12.2	ROUTE 2			
	Main Road, bed Road, bed right), or le Home Affa left into Pr	d. Turn right onto Prospecton Road and left into coming Delta Road, left into Tiger Rocks Drive eft into Ernest Clockie, right into Mack Road tu airs and return along Prospecton Road, left into	o Joyn and rig rning lo o Joyno ad, righ	e, right into Inwabi Road and left into Isipingo Old her Road, right into the Avenue East, left into Beach ght into Outer Circuit Road into Joyner Road (left or eft into Joyner Road and left at Prospecton Road to er Road, becoming Jeffels Road, into Wilcox Road, ht into Alexandra Avenue, to Taxi Rank, or from ane Taxi Rank.
12.3	ROUTE 3			
	Main Roa Drive to S the Avenu	d. Turn right into Prospecton Road into Prospe apref Gates, turn around at Sapref Gates and	cton, le return	nue, right into Inwabi Road and left into Isipingo Old eft into the Avenue East, and left into Refinery along Refinery Road into Joyner Road or right into ingo Old Main Road to Taxi Rank in Alexandra
12.4	ROUTE 4			
	ISIPINGO	TO JACOBS		
	Main Roa Road, left		into the	omas Lane, right into Church Lane, left into Old e M4, right into Quality Street, left into Chamberlin lity Street, left into the M4 and proceed to the

		transport         Department:         Transport         Province of KwaZulu-Natal		GAZETTE LGKZNG14-2017-JUL REGION: ALL
1)	Application	Number: APP0090392	2)	Gazette Number: LGKZNG14-2017-JUL
3)	ID NO. 7209	MB MAGWAZA 115471088 1: DALTON TAXI ASSOCIATION (DBN)	4)	Applicant Address: H92 SBUSISO MDAKANE RD UMLAZI TOWNSHIP KWAZULU NATAL 4066
5)		ence Holder: NOT APPLICABLE APPLICABLE	6)	Existing Licence Holder Address: NOT APPLICABLE
7)	Type of app	lication: NEW OPERATING LICENCE	8)	Operating Licence Number: LKNKZN0128468
9)	Vehicle Typ	e: MINIBUS	10)	1 X 15 (SEATED) + 0 (STANDING)
11)	Region: DU	RBAN CENTRAL		
12.1	From Rank number 100 on Sydney Road, turn right Canberra Road, right into Gale Street, turn left into Berea Road, into the Western Freeway (N3), into the N2 and proceed along the N2, pass Tongaat Tollgate, pass Mvoti Tollgate and across Tugela River, pass Dokodweni Plaza, turn left and join Eshowe Main Road, from Eshowe straight to Osborne Road, turn left to Ntumeni, into Osungulweni, that is where we start to pick up and drop off passengers, go through to Lindela, pass Mthungweni, pass Tulwane to Jameson Drift and return.			
	From Ra Road, int left to tak	nk number 100 on Sydney Road, turn right C to the N3, into the N2 North Coast and along	the N2, p	Road, turn right into Gale Street, turn left into Berea ass Tongaat Tollgate, pass Mvoti Tollgate, keep , pass Gcothoyi, pass Vukaphansi, pass Jameson
12.3	From Lin	Drift pick and drop back to Lindela Doing th	isuze pass le same.	s Ntulwane River pass Manyane River straight to
12.4	From rar Kranskop	o pick and drop and return to Lindela	Ndwane p	ass Tugela River, pass Ntunjambili straight to
12.5	From Ta: and retur	ELA TO NAKANDLA xi Rank pass Umvuzane River pass Nkandla n doing the same	a Forest pi	ck and drop passengers straight to Inkandal direct
12.6	From Lin	ELA TO ESHOWE AND NKOSINI dela Rank left top Nkosini back to Lindela tu direct and returndoing the same	rn right to	Sungulweni Ntumein pick and drop all the way to

	<b>transport</b> Department:         Transport         Province of KwaZulu-Natal		GAZETTE LGKZNG14-2017-JUL REGION: ALL
1)	Application Number: APP0090397	2)	Gazette Number: LGKZNG14-2017-JUL
3)	Applicant: SK MBATHA ID NO. 7109290705088 Association: NQUTHU DISTRICT PIONEERS TAXI ASSOC.	4)	Applicant Address: P.O. BOX 436 NQUTHU KWAZULU - NATAL 3135
5)	Existing Licence Holder: NOT APPLICABLE ID NO. NOT APPLICABLE	6)	Existing Licence Holder Address: NOT APPLICABLE
7)	Type of application: NEW OPERATING LICENCE	8)	Operating Licence Number: NOTAVAILABLE
9)	Vehicle Type: MINIBUS	10)	1 X 15 (SEATED) + 0 (STANDING)
11)	Region: UMZINYATHI		
12.1	FROM NQUTHU TAXI RANK R66 PROCEED TO MN DUNDEE ALONG VICTORIA STREET, INTO KAREL BY PASS NEWCASTLE AND PROCEEDING THROU PIENAAR STREET (R543) INTO AND ALONG R23 TO ALONG BOTHA STREET, LOMBARD STREET, KROO AND BALFOUR TOWARDS HEIDELBERG, TURN RIO TAXI RANK AND PROCEED INTO AND ALONG N17 PROCEED DIRECT TO M2 INTO AND ALONG N12, F RETURN INTO NQUTHU ALONG THE FORWARD RO	LANDM GH VOL O STAN G STRE GHT INT TO GEF PEASE	IAN, JOINING R68, RIGHT INTO AND LONG N11, LKRUST ALONG JOUBERT STREET INTO DAN IDERTON, PASSING THROUGH STANDERTON, EET INTO R23 BY PASSING GREYLINGSTAD TO N3, PROCEED DIRECT INTO VOSLOORUS RMISTON TAXI RANK, OFF LOADING ONLY AND ROAD INTO BARA CITY TAXI RANK AND
12.2	FROM NQUTU TAXI RANK INTO R34 TO BLOODRIV PROCEED AS IN ROUTE 1 ABOVE.	′ER, BY	PASSING UTRECHT, RIGHT INTO N11 AND
12.3	FROM NQUTHU TAXI RANK INTO AND ALONG R68 THROUGH MELMOTH, RIGHT INTO R66 PASSING T INTO R102 TO NGINGINDLOVU AND PROCEED TO STANGER AND TO N2,RIGHT INTO R1020/N2 AND I UMNGENI ROAD (R102) SETTING DOWN AT DURB, INTO SOLDIERS WAY, RIGHT INTO LEOPOLD STRI STREET,RIGHT INTO WARWICK AVENUE, INTO UN WARWICK AVENUE, RIGHT INTO ALICE STREET, L ROAD AND RETURN TO NQUTHU ALONG THE FOR	THROUG STANG PROCE AN STA EET, LE IIVERSI EFT IN	GH ESHOWE, PROCEED ALONG R66,RIGHT SER ALONG R102,PASSING THROUGH ED DIRECT TO DURBAN INTO R102 INTO ATION AND PROCEED ALONG UMNGENI ROAD EFT INTO MARKET STREET,RIGHT INTO SMITH ITY AVENUE TAXI RANK AND RETURN ALONG TO ALBERT STREET,RIGHT INTO UMNGENI
12.4	FROM NQUTHU TAXI RANK ALONG THE SAME RO KWALINI TURN LEFT INTO AND ALONG R34,WHICH EMPANGENI TAXI RANK AND RETURN THE FORW	H BECO	MES MAIN ROAD AND PROCEED DIRECT TO
12.5	FROM NQUTHU TAXI RANK, INTO P36/2 INTO R68,I SMITH STREET INTO DUNDEE TAXI RANK AND RE REVERSE.		
12.6	FROM NQUTHU TAXI RANK TO NONDWENI TAXI R THE FORWARD ROUTE IN REVERSE.(PICKING UP		
12.7	ROAD CROSSING WHICH IS R17, TURN LEFT INTO STREET, LEFT INTO CHURCH STREET AND TURN I FORWARD ROUTE IN RESERVE.	R34 AN LEFT IN	ND PROCEED INTO AND ALONG EAST ITO VRYHEID TAXI RANK AND RETURN ALONG
12.8	R68,TURN LEFT TO GRAVEL ROAD P432 DOWN TO RIGHT INTO AND R34,LEFT INTO AND ALONG R66 PASSENGERS ALONG THE FORWARD ROUTE IN F	) A T-JL INTO U RESER\	UNCTION FROM VRYHEID TO MELMOTH (R34) JLUNDI TAXI RANK AND RETURN WITH SOME VE.
12.9	FROM NQUTHU TAXI RANK,INTO AND ALONG P36/ THROUGH DUNDEE ALONG VICTORIA STREET,INT PROCEED ALONG R68,BYPASSING GLENCOE.LEF ROBOT,TURN LEFT INTO ILLING ROAD,AND PROC ALONG THE FORWARDS ROUTE IN REVERSE	TO KAR T INTO	EL LANDMAN STREET, JOINING R68 AND ALONG N11-2 TO LADYSMITH.AT THE FIRST



transport
Department:

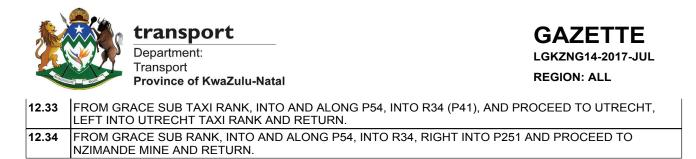


ī

Transport Province of KwaZulu-Natal

REGION: ALL

12.10	FROM NQUTHU TAXI RANK PROCEED AS PER ROUTE 31 TO LADYSMITH. UPON ENTERING LAD TO PIETERMARITZBURG VIA DUNDEE VIA WHICH BECOMES R33/R68 VIA GLENCOE R1YSMITH TURN LEFT AT THE FIRST TRAFFIC LIGHT INTO AND ALONG R44 INTO P325 BECOMING P544,INTO R103 BYPASSING COLENSO INTO N3 AND PROCEED DIRECT TO PIETERMARITZBURG. ENTERING PIETERMARITZBURG LEFT INTO THE CHURCH STREET OFF-RAMP, RIGHT INTO CHURCH STREET AND PROCEEDS INTO THE APPROVED TAXI RANK OFF CHURCH STREET AND RETURN ALONG THE FORWARD ROUTE IN REVERSE.
12.11	FROM NQUTHU TAXI RANK INTO AND ALONG R68 AND AND TURN RIGHT INTO P16/3 TO P32 KWABALOYI QHUDENI AND RETURN TO NQUTHU WITH ALONG THE FOWARD ROUTE IN REVERSE.
12.12	FROM SIBONGILE ALONG L1993 INTO R68 AND PROCEED INTO NQUTHU TAXI RANK AND RETURN.
12.13	FROM MABULULWANE SUB TAXI RANK INTO AND ALONG D1297 INTO R68 AND PROCEED TO NQUTHU TAXI RANK AND RETURN.
12.14	FROM NQUTHU TAXI RANK INTO AND ALONG INTO AND ALONG P54 TO BLOOD RIVER,INTO R34 (P41),INTO R37,LEFT INTO N11 AND PROCEED TO NEWCASTLE,INTO ALLEN STREET AT THE LAST ROBOT TURN LEFT AND RIGHT TO NEWCASTLE TAXI RANK RETURN TO NQUTHU ALONG THE FORWARD ROUTE IN REVERSE.
12.15	FROM NQUTHU TO EMONDLO TAXI RANK ALONG P54,TURN OFF AT MASONDO CROSSING WHICH BECOMES R9 PICKING UP AND DROPPING OFF EN ROUTE AND RETURN ALONG THE FORWARD ROUTE IN REVERSE.
12.16	FROM NQUTHU INTO AND ALONG P54,TURN OFF AT MASONDO CROSSING WHICH BECOMES R9,PROCEED ALONG MONDLO/GOBINSIMBI WHICH BECOMES R14 AND PROCEED TO JUNCTION OF VRYHEID AND MELMOTH ROADS WHICH BECOMES R43 AND PROCEED TO UTRECHT STREET IN VRYHEID.AT THE FIRST ROBOT, TURN RIGHT AND SHORT LEFT VRYHEID TAXI RANK AND RETURN ALONG THE FORWARD ROUTE IN REVERSE.
12.17	FROM KWAMBATHA TRADING STORE INTO AND ALONG D1347,RIGHT INTO P54 AND PROCEED TO NQUTHU TAXI RANK AND RETURN ALONG THE FORWARD ROUTE IN REVERSE.
12.18	FROM AUGUSTINE'S SCHOOL INTO AND ALONG D1361,RIGHT INTO R68 AND PROCEED TO NQUTHU TAXI RANK AND RETURN ALONG THE FORWARD ROUTE IN RESERVE.
12.19	FROM SILUTSHANA SUB RANK INTO AND ALONG R68 TO NQUTHU TAXI RANK AND RETURN ALONG THE FORWARD ROUTE IN RESERVE
12.20	FROM MABULULWANE SUB TAXI RANK INTO AND ALONG D1297 INTO R68 AND PROCEED TO NQUTHU TAXI RANK AND RETURN.
12.21	FROM HLATHI DAM SUB RANK INTO AND ALONG R68 TO NQUTHU TAXI RANK AND RETURN ALONG THE FORWARD ROUTE IN RESERVE.
12.22	FROM ISANDLWANA SUB RANK INTO AND ALONG P58,TURN LEFT INTO R68 AND PROCEED TO NQUTHU TAXI RANK AND RETURN ALONG THE FORWARD ROUTE IN REVERSE.
12.23	FROM NQUTHU TAXI RANK INTO AND ALONG R68 TO FORT LOUIS,INTO AND ALONG P50-3 STRAIGHT TO NKANDLA TAXI RANK AND RETURN ALONG THE FORWARD ROUTE IN REVERSE.
12.24	FROM NCEPHENI SUB TAXI RANK INTO AND ALONG P58,TURN INTO R68 AND PROCEED TO NQUTHU TAXI RANK AND RETURN ALONG THE FORWARD ROUTE IN RESERVE.
12.25	FROM HLAZAKAZI SUB TAXI RANK INTO AND ALONG D1362, INTO R68 AND PROCEED TO NQUTHU TAXI RANK AND RETURN.
12.26	FROM MBOKODWE TO NQUTHU INTO AND ALONG L1992, INTO R68 PROCEED TO NQUTHU TAXI RANK AND RETURN.
12.27	FROM GRACE SUB RANK INTO AND ALONG P53 TO NQUTHU TAXI RANK AND RETURN.
12.28	FROM GRACE SUB RANK, INTO AND ALONG P54, INTO R34, RIGHT INTO P251 AND PROCEED TO NZIMANDE MINE AND RETURN.
12.29	FROM GRACE SUB RANK TO MONDLO ALONG P411 AND RETURN.
12.30	FROM GRACE SUB RANK TO DUNDEE, INTO AND ALONG P54, LEFT INTO AND ALONG P34-2, INTO P33 INTO VICTORIA STREET, RIGHT INTO SMITH STREET, INTO THE DUNDEE TAXI RANK AND RETURN.
12.31	FROM GRACE SUB RANK TO VRYHEID, INTO AND ALONG P54, RIGHT INTO AND ALONG P34-2, INTO KERK –CHURCH STREET, TO THE VRYHEID TAXI RANK AND RETURN,
12.32	FROM GRACE SUB RANK TO KINGSLEY, INTO AND ALONG P54 TO BLOODRIVER, LEFT INTO P34-2, INTO P33, LEFT INTO KINGSLEY, INTO AN APPROVED TAXI RANK AND RETURN.



			<b>transport</b> Department: Transport Province of KwaZulu-Natal		GAZETTE LGKZNG14-2017-JUL REGION: ALL
1)	Ар	plication N	Number: APP0090403	2)	Gazette Number: LGKZNG14-2017-JUL
3)	ID As	NO. 61021	<i>I</i> BUTHELEZI 15481085 NQUTHU DISTRICT PIONEERS TAXI	4)	Applicant Address: P.O. BOX170 NQUTHU KWAZULU-NATAL
5)			nce Holder: NOT APPLICABLE APPLICABLE	6)	3135 Existing Licence Holder Address: NOT APPLICABLE
7)	Ту	pe of appli	cation: NEW OPERATING LICENCE	8)	Operating Licence Number: NOTAVAILABLE
9)	Ve	hicle Type	: MINIBUS	10)	1 X 15 (SEATED) + 0 (STANDING)
11)	Re	gion: UMZ	INYATHI		
12.1		DUNDEE / BY PASS PIENAAR ALONG BO AND BALF TAXI RAN PROCEEL	ALONG VICTORIA STREET, INTO KAREL LA NEWCASTLE AND PROCEEDING THROUGH STREET (R543) INTO AND ALONG R23 TO S OTHA STREET, LOMBARD STREET, KROG S FOUR TOWARDS HEIDELBERG, TURN RIGH	NDM/ STANI STRE IT INT O GEF	
12.2			UTU TAXI RANK INTO R34 TO BLOODRIVEI ) AS IN ROUTE 1 ABOVE.	R, BYI	PASSING UTRECHT, RIGHT INTO N11 AND
12.3		THROUGH INTO R102 STANGER UMNGENI INTO SOL STREET,F WARWICH	2 TO NGINGINDLOVU AND PROCEED TO S R AND TO N2,RIGHT INTO R1020/N2 AND PF I ROAD (R102) SETTING DOWN AT DURBAN DIERS WAY, RIGHT INTO LEOPOLD STREE RIGHT INTO WARWICK AVENUE, INTO UNIV	ROUC TANG ROCEI STAT T, LE (ERSI FT INT	GH ESHOWE, PROCEED ALONG R66,RIGHT SER ALONG R102,PASSING THROUGH ED DIRECT TO DURBAN INTO R102 INTO TION AND PROCEED ALONG UMNGENI ROAD FT INTO MARKET STREET,RIGHT INTO SMITH ITY AVENUE TAXI RANK AND RETURN ALONG TO ALBERT STREET,RIGHT INTO UMNGENI
12.4		KWALINI <sup>-</sup>		BECO	IN 3ABOVE, UP TO NKWALINI ALONG R66 AT MES MAIN ROAD AND PROCEED DIRECT TO DUTE IN REVERSE.
12.5			REET INTO DUNDEE TAXI RANK AND RETU		ITO R33 INTO VICTORIA STREET, RIGHT INTO TO NQUTHU ALONG THE FORWARD ROUTE IN
12.6			UTHU TAXI RANK TO NONDWENI TAXI RAN WARD ROUTE IN REVERSE.(PICKING UP AI		ONG MAIN ROAD (P36-2 AND RETURN ALONG ETTING DOWN PASSENGERS EN ROUTE.
12.7		ROAD CR STREET,L FORWARI	OSSING WHICH IS R17, TURN LEFT INTO R EFT INTO CHURCH STREET AND TURN LE D ROUTE IN RESERVE.	34 AN	ITO VRYHEID TAXI RANK AND RETURN ALONG
12.8		R68,TURN RIGHT IN		A T-JL ITO U	JNCTION FROM VRYHEID TO MELMOTH (R34) JLUNDI TAXI RANK AND RETURN WITH SOME
12.9		THROUGH PROCEEL ROBOT,TI	UTHU TAXI RANK,INTO AND ALONG P36/1 H DUNDEE ALONG VICTORIA STREET,INTC D ALONG R68,BYPASSING GLENCOE.LEFT URN LEFT INTO ILLING ROAD,AND PROCEI HE FORWARDS ROUTE IN REVERSE	) KAŔ INTO	EL LANDMAN STREET, JOINING R68 AND ALONG N11-2 TO LADYSMITH.AT THE FIRST



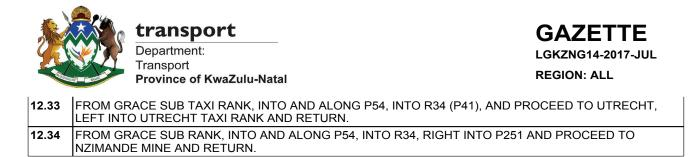
transport

### GAZETTE LGKZNG14-2017-JUL

Transport Province of KwaZulu-Natal

**REGION: ALL** 

12.10	FROM NQUTHU TAXI RANK PROCEED AS PER ROUTE 31 TO LADYSMITH. UPON ENTERING LAD TO PIETERMARITZBURG VIA DUNDEE VIA WHICH BECOMES R33/R68 VIA GLENCOE R1YSMITH TURN LEFT AT THE FIRST TRAFFIC LIGHT INTO AND ALONG R44 INTO P325 BECOMING P544,INTO R103 BYPASSING COLENSO INTO N3 AND PROCEED DIRECT TO PIETERMARITZBURG. ENTERING PIETERMARITZBURG LEFT INTO THE CHURCH STREET OFF-RAMP, RIGHT INTO CHURCH STREET AND PROCEEDS INTO THE APPROVED TAXI RANK OFF CHURCH STREET AND RETURN ALONG THE FORWARD ROUTE IN REVERSE.
12.11	FROM NQUTHU TAXI RANK INTO AND ALONG R68 AND AND TURN RIGHT INTO P16/3 TO P32 KWABALOYI QHUDENI AND RETURN TO NQUTHU WITH ALONG THE FOWARD ROUTE IN REVERSE.
12.12	FROM SIBONGILE ALONG L1993 INTO R68 AND PROCEED INTO NQUTHU TAXI RANK AND RETURN.
12.13	FROM MABULULWANE SUB TAXI RANK INTO AND ALONG D1297 INTO R68 AND PROCEED TO NQUTHU TAXI RANK AND RETURN.
12.14	FROM NQUTHU TAXI RANK INTO AND ALONG INTO AND ALONG P54 TO BLOOD RIVER,INTO R34 (P41),INTO R37,LEFT INTO N11 AND PROCEED TO NEWCASTLE,INTO ALLEN STREET AT THE LAST ROBOT TURN LEFT AND RIGHT TO NEWCASTLE TAXI RANK RETURN TO NQUTHU ALONG THE FORWARD ROUTE IN REVERSE.
12.15	FROM NQUTHU TO EMONDLO TAXI RANK ALONG P54,TURN OFF AT MASONDO CROSSING WHICH BECOMES R9 PICKING UP AND DROPPING OFF EN ROUTE AND RETURN ALONG THE FORWARD ROUTE IN REVERSE.
12.16	FROM NQUTHU INTO AND ALONG P54, TURN OFF AT MASONDO CROSSING WHICH BECOMES R9, PROCEED ALONG MONDLO/GOBINSIMBI WHICH BECOMES R14 AND PROCEED TO JUNCTION OF VRYHEID AND MELMOTH ROADS WHICH BECOMES R43 AND PROCEED TO UTRECHT STREET IN VRYHEID.AT THE FIRST ROBOT, TURN RIGHT AND SHORT LEFT VRYHEID TAXI RANK AND RETURN ALONG THE FORWARD ROUTE IN REVERSE.
12.17	FROM KWAMBATHA TRADING STORE INTO AND ALONG D1347, RIGHT INTO P54 AND PROCEED TO NQUTHU TAXI RANK AND RETURN ALONG THE FORWARD ROUTE IN REVERSE.
12.18	FROM AUGUSTINE'S SCHOOL INTO AND ALONG D1361,RIGHT INTO R68 AND PROCEED TO NQUTHU TAXI RANK AND RETURN ALONG THE FORWARD ROUTE IN RESERVE.
12.19	FROM SILUTSHANA SUB RANK INTO AND ALONG R68 TO NQUTHU TAXI RANK AND RETURN ALONG THE FORWARD ROUTE IN RESERVE
12.20	FROM MABULULWANE SUB TAXI RANK INTO AND ALONG D1297 INTO R68 AND PROCEED TO NQUTHU TAXI RANK AND RETURN.
12.21	FROM HLATHI DAM SUB RANK INTO AND ALONG R68 TO NQUTHU TAXI RANK AND RETURN ALONG THE FORWARD ROUTE IN RESERVE.
12.22	FROM ISANDLWANA SUB RANK INTO AND ALONG P58, TURN LEFT INTO R68 AND PROCEED TO NQUTHU TAXI RANK AND RETURN ALONG THE FORWARD ROUTE IN REVERSE.
12.23	FROM NQUTHU TAXI RANK INTO AND ALONG R68 TO FORT LOUIS,INTO AND ALONG P50-3 STRAIGHT TO NKANDLA TAXI RANK AND RETURN ALONG THE FORWARD ROUTE IN REVERSE.
12.24	FROM NCEPHENI SUB TAXI RANK INTO AND ALONG P58,TURN INTO R68 AND PROCEED TO NQUTHU TAXI RANK AND RETURN ALONG THE FORWARD ROUTE IN RESERVE.
12.25	FROM HLAZAKAZI SUB TAXI RANK INTO AND ALONG D1362, INTO R68 AND PROCEED TO NQUTHU TAXI RANK AND RETURN.
12.26	FROM MBOKODWE TO NQUTHU INTO AND ALONG L1992, INTO R68 PROCEED TO NQUTHU TAXI RANK AND RETURN.
12.27	FROM GRACE SUB RANK INTO AND ALONG P53 TO NQUTHU TAXI RANK AND RETURN.
12.28	FROM GRACE SUB RANK, INTO AND ALONG P54, INTO R34, RIGHT INTO P251 AND PROCEED TO NZIMANDE MINE AND RETURN.
12.29	FROM GRACE SUB RANK TO MONDLO ALONG P411 AND RETURN.
12.30	FROM GRACE SUB RANK TO DUNDEE, INTO AND ALONG P54, LEFT INTO AND ALONG P34-2, INTO P33 INTO VICTORIA STREET, RIGHT INTO SMITH STREET, INTO THE DUNDEE TAXI RANK AND RETURN.
12.31	FROM GRACE SUB RANK TO VRYHEID, INTO AND ALONG P54, RIGHT INTO AND ALONG P34-2, INTO KERK –CHURCH STREET, TO THE VRYHEID TAXI RANK AND RETURN,
12.32	FROM GRACE SUB RANK TO KINGSLEY, INTO AND ALONG P54 TO BLOODRIVER, LEFT INTO P34-2, INTO P33, LEFT INTO KINGSLEY, INTO AN APPROVED TAXI RANK AND RETURN.



	<b>transport</b> Department:         Transport         Province of KwaZulu-Natal		<b>GAZETTE</b> LGKZNG14-2017-JUL REGION: ALL
1)	Application Number: APP0090404	2)	Gazette Number: LGKZNG14-2017-JUL
3)	Applicant: DK MOTLOUNG ID NO. 7501305690083 Association: NQUTHU DISTRICT PIONEERS TAXI ASSOC.	4)	Applicant Address: P.O.BOX 2567 NQUTHU KWAZULU-NATAL 3135
5)	Existing Licence Holder: NOT APPLICABLE ID NO. NOT APPLICABLE	6)	Existing Licence Holder Address: NOT APPLICABLE
7)	Type of application: NEW OPERATING LICENCE	8)	Operating Licence Number: NOTAVAILABLE
9)	Vehicle Type: MINIBUS	10)	1 X 15 (SEATED) + 0 (STANDING)
11)	Region: UMZINYATHI		
12.1	FROM NQUTHU TAXI RANK R66 PROCEED TO MN DUNDEE ALONG VICTORIA STREET, INTO KAREL BY PASS NEWCASTLE AND PROCEEDING THROU PIENAAR STREET (R543) INTO AND ALONG R23 T ALONG BOTHA STREET, LOMBARD STREET, KRO AND BALFOUR TOWARDS HEIDELBERG, TURN RI TAXI RANK AND PROCEED INTO AND ALONG N17 PROCEED DIRECT TO M2 INTO AND ALONG N12, RETURN INTO NQUTHU ALONG THE FORWARD R	LANDM JGH VOL O STAN G STRE GHT INT TO GEF PEASE I	IAN, JOINING R68, RIGHT INTO AND LONG N11, LKRUST ALONG JOUBERT STREET INTO DAN IDERTON, PASSING THROUGH STANDERTON, EET INTO R23 BY PASSING GREYLINGSTAD TO N3, PROCEED DIRECT INTO VOSLOORUS RMISTON TAXI RANK, OFF LOADING ONLY AND ROAD INTO BARA CITY TAXI RANK AND
12.2	FROM NQUTU TAXI RANK INTO R34 TO BLOODRIN PROCEED AS IN ROUTE 1 ABOVE.	VER, BY	PASSING UTRECHT, RIGHT INTO N11 AND
12.3	FROM NQUTHU TAXI RANK INTO AND ALONG R68 THROUGH MELMOTH, RIGHT INTO R66 PASSING INTO R102 TO NGINGINDLOVU AND PROCEED TO STANGER AND TO N2,RIGHT INTO R1020/N2 AND UMNGENI ROAD (R102) SETTING DOWN AT DURE INTO SOLDIERS WAY, RIGHT INTO LEOPOLD STR STREET,RIGHT INTO WARWICK AVENUE, INTO UI WARWICK AVENUE, RIGHT INTO ALICE STREET, I ROAD AND RETURN TO NQUTHU ALONG THE FO	THROU( ) STANG PROCE SAN STA EET, LE NIVERSI LEFT IN	GH ESHOWE, PROCEED ALONG R66,RIGHT GER ALONG R102,PASSING THROUGH EED DIRECT TO DURBAN INTO R102 INTO ATION AND PROCEED ALONG UMNGENI ROAD EFT INTO MARKET STREET,RIGHT INTO SMITH ITY AVENUE TAXI RANK AND RETURN ALONG TO ALBERT STREET,RIGHT INTO UMNGENI
12.4	FROM NQUTHU TAXI RANK ALONG THE SAME RC KWALINI TURN LEFT INTO AND ALONG R34,WHIC EMPANGENI TAXI RANK AND RETURN THE FORW	H BECO	DMES MAIN ROAD AND PROCEED DIRECT TO
12.5	FROM NQUTHU TAXI RANK, INTO P36/2 INTO R68 SMITH STREET INTO DUNDEE TAXI RANK AND RE REVERSE.		
12.6	FROM NQUTHU TAXI RANK TO NONDWENI TAXI F THE FORWARD ROUTE IN REVERSE.(PICKING UF		
12.7	ROAD CROSSING WHICH IS R17, TURN LEFT INTO STREET,LEFT INTO CHURCH STREET AND TURN FORWARD ROUTE IN RESERVE.	) R34 AM	ND PROCEED INTO AND ALONG EAST
12.8	R68,TURN LEFT TO GRAVEL ROAD P432 DOWN T RIGHT INTO AND R34,LEFT INTO AND ALONG R66 PASSENGERS ALONG THE FORWARD ROUTE IN	O A T-JL S INTO U	UNCTION FROM VRYHEID TO MELMOTH (R34) JLUNDI TAXI RANK AND RETURN WITH SOME
12.9	FROM NQUTHU TAXI RANK,INTO AND ALONG P36 THROUGH DUNDEE ALONG VICTORIA STREET,IN PROCEED ALONG R68,BYPASSING GLENCOE.LEI ROBOT,TURN LEFT INTO ILLING ROAD,AND PROC ALONG THE FORWARDS ROUTE IN REVERSE	TO KAŔ TI INTO	EL LANDMAN STREET, JOINING R68 AND ALONG N11-2 TO LADYSMITH.AT THE FIRST



1

transport Department:



Transport Province of KwaZulu-Natal

**REGION: ALL** 

12.10	FROM NQUTHU TAXI RANK PROCEED AS PER ROUTE 31 TO LADYSMITH. UPON ENTERING LAD TO PIETERMARITZBURG VIA DUNDEE VIA WHICH BECOMES R33/R68 VIA GLENCOE R1YSMITH TURN LEFT AT THE FIRST TRAFFIC LIGHT INTO AND ALONG R44 INTO P325 BECOMING P544,INTO R103 BYPASSING COLENSO INTO N3 AND PROCEED DIRECT TO PIETERMARITZBURG. ENTERING PIETERMARITZBURG LEFT INTO THE CHURCH STREET OFF-RAMP, RIGHT INTO CHURCH STREET AND PROCEEDS INTO THE APPROVED TAXI RANK OFF CHURCH STREET AND RETURN ALONG THE FORWARD ROUTE IN REVERSE.
12.11	FROM NQUTHU TAXI RANK INTO AND ALONG R68 AND AND TURN RIGHT INTO P16/3 TO P32 KWABALOYI QHUDENI AND RETURN TO NQUTHU WITH ALONG THE FOWARD ROUTE IN REVERSE.
12.12	FROM SIBONGILE ALONG L1993 INTO R68 AND PROCEED INTO NQUTHU TAXI RANK AND RETURN.
12.13	FROM MABULULWANE SUB TAXI RANK INTO AND ALONG D1297 INTO R68 AND PROCEED TO NQUTHU TAXI RANK AND RETURN.
12.14	FROM NQUTHU TAXI RANK INTO AND ALONG INTO AND ALONG P54 TO BLOOD RIVER,INTO R34 (P41),INTO R37,LEFT INTO N11 AND PROCEED TO NEWCASTLE,INTO ALLEN STREET AT THE LAST ROBOT TURN LEFT AND RIGHT TO NEWCASTLE TAXI RANK RETURN TO NQUTHU ALONG THE FORWARD ROUTE IN REVERSE.
12.15	FROM NQUTHU TO EMONDLO TAXI RANK ALONG P54,TURN OFF AT MASONDO CROSSING WHICH BECOMES R9 PICKING UP AND DROPPING OFF EN ROUTE AND RETURN ALONG THE FORWARD ROUTE IN REVERSE.
12.16	FROM NQUTHU INTO AND ALONG P54,TURN OFF AT MASONDO CROSSING WHICH BECOMES R9,PROCEED ALONG MONDLO/GOBINSIMBI WHICH BECOMES R14 AND PROCEED TO JUNCTION OF VRYHEID AND MELMOTH ROADS WHICH BECOMES R43 AND PROCEED TO UTRECHT STREET IN VRYHEID.AT THE FIRST ROBOT, TURN RIGHT AND SHORT LEFT VRYHEID TAXI RANK AND RETURN ALONG THE FORWARD ROUTE IN REVERSE.
12.17	FROM KWAMBATHA TRADING STORE INTO AND ALONG D1347,RIGHT INTO P54 AND PROCEED TO NQUTHU TAXI RANK AND RETURN ALONG THE FORWARD ROUTE IN REVERSE.
12.18	FROM AUGUSTINE'S SCHOOL INTO AND ALONG D1361,RIGHT INTO R68 AND PROCEED TO NQUTHU TAXI RANK AND RETURN ALONG THE FORWARD ROUTE IN RESERVE.
12.19	FROM SILUTSHANA SUB RANK INTO AND ALONG R68 TO NQUTHU TAXI RANK AND RETURN ALONG THE FORWARD ROUTE IN RESERVE
12.20	FROM MABULULWANE SUB TAXI RANK INTO AND ALONG D1297 INTO R68 AND PROCEED TO NQUTHU TAXI RANK AND RETURN.
12.21	FROM HLATHI DAM SUB RANK INTO AND ALONG R68 TO NQUTHU TAXI RANK AND RETURN ALONG THE FORWARD ROUTE IN RESERVE.
12.22	FROM ISANDLWANA SUB RANK INTO AND ALONG P58,TURN LEFT INTO R68 AND PROCEED TO NQUTHU TAXI RANK AND RETURN ALONG THE FORWARD ROUTE IN REVERSE.
12.23	FROM NQUTHU TAXI RANK INTO AND ALONG R68 TO FORT LOUIS,INTO AND ALONG P50-3 STRAIGHT TO NKANDLA TAXI RANK AND RETURN ALONG THE FORWARD ROUTE IN REVERSE.
12.24	FROM NCEPHENI SUB TAXI RANK INTO AND ALONG P58,TURN INTO R68 AND PROCEED TO NQUTHU TAXI RANK AND RETURN ALONG THE FORWARD ROUTE IN RESERVE.
12.25	FROM HLAZAKAZI SUB TAXI RANK INTO AND ALONG D1362, INTO R68 AND PROCEED TO NQUTHU TAXI RANK AND RETURN.
12.26	FROM MBOKODWE TO NQUTHU INTO AND ALONG L1992, INTO R68 PROCEED TO NQUTHU TAXI RANK AND RETURN.
12.27	FROM GRACE SUB RANK INTO AND ALONG P53 TO NQUTHU TAXI RANK AND RETURN.
12.28	FROM GRACE SUB RANK, INTO AND ALONG P54, INTO R34, RIGHT INTO P251 AND PROCEED TO NZIMANDE MINE AND RETURN.
12.29	FROM GRACE SUB RANK TO MONDLO ALONG P411 AND RETURN.
12.30	FROM GRACE SUB RANK TO DUNDEE, INTO AND ALONG P54, LEFT INTO AND ALONG P34-2, INTO P33 INTO VICTORIA STREET, RIGHT INTO SMITH STREET, INTO THE DUNDEE TAXI RANK AND RETURN.
12.31	FROM GRACE SUB RANK TO VRYHEID, INTO AND ALONG P54, RIGHT INTO AND ALONG P34-2, INTO KERK –CHURCH STREET, TO THE VRYHEID TAXI RANK AND RETURN,
12.32	FROM GRACE SUB RANK TO KINGSLEY, INTO AND ALONG P54 TO BLOODRIVER, LEFT INTO P34-2, INTO P33, LEFT INTO KINGSLEY, INTO AN APPROVED TAXI RANK AND RETURN.



## GAZETTE LGKZNG14-2017-JUL

**REGION: ALL** 

12.33 FROM GRACE SUB RANK, INTO AND ALONG P54, INTO R34, RIGHT INTO P251 AND PROCEED TO NZIMANDE MINE AND RETURN.

			transport			GAZETTE
9	24		Department: Transport			LGKZNG14-2017-JUL
~	<b>ANSISUKUM</b>		Province of KwaZulu-Natal			REGION: ALL
1)	Ар	plication N	Number: APP0090417	2)	Gazette Number: LG	KZNG14-2017-JUL
	ID As:	<b>NO</b> . 82071	GLUCKSTADT TAXI OWNERS	4)	Applicant Address: PO BOX 46 SWART MFOLOZI KWAZULU -NATAL 3115	
5)			nce Holder: NOT APPLICABLE APPLICABLE	6)	Existing Licence Hol NOT APPLICABLE	lder Address:
7)	Ту	pe of appli	cation: NEW OPERATING LICENCE	8)	Operating Licence N	umber: NOTAVAILABLE
9)	Vel	hicle Type	: MINIBUS	10)	1 X 15 (SEATED) + 0	(STANDING)
		gion: ZULl				
12.1		NTABANK LENJANE	ADT START POINT FROM GLUCKSTADT ULU TO JOIN P219 PASS GLUCKSTADT AND SHOBA AND PROCEED TO EAST S FT INTO PLAZA TAXI RANK AND RETURN	STORE	TO JOIN R34 AND TUR AND TURN RIGHT INT	RN RIGHT TO PASS O CHURCH STREET,
12.2		KWAMLAN R34 TO TU GLUCKST AND CHU	ENI START POINT FROM ENHLOPHENI AU MBO, ZWELISHA AND WITPOS AND RETU JRN LEFT AND GO STRAIGHT PASS WH ADT AND ALIGHT ONLY, AND AT LENJAI RCH STREET, TURN RIGHT GO 1/4 KM, T E ROAD TO NHLOPHENI.	URN TO ITE MFO NE AND	ENHLOPHENI ROAD, LOZI GARAGE, AND F PROCEED STRAIGHT	GO STRAIGHT TO JOIN PROCEED TO TO JOIN EAST STREET
12.3		AND TURI	FOLOZI FROM SWART MFOLOZI AND JC N RIGHT AND PROCEED AT LENJANE AN PLAXA TAXI RANK AND RETURN WITH T	ND SHOE	BA, ENTER EAST STR	EET TURN RIGHT 1/4KM,
12.4		RIGHT IN JOIN EAS	NI START POINT FROM MPEMBENI INTO FO P220 ROAD, TO MSAGWENI STORE, <sup>-</sup> T STREET TURN RIGHT GO 1/4KM, TURN AD TO MPEMBENI.	TURN LE	FT TO JOIN R34, PAS	S LENJANE STORE, TO
12.5		AND JOIN	VELA ALONG P487 AND PASS WARMBA R34 AND TURN RIGHT AND PASS LENJ , TURN RIGHT TO PLAZA TAXI RANK AN	ANE ANE	O SHOBA TO JOIN EAS	ST STREET TURN RIGHT
12.6		P244/1, TU PASS WH	EDLENI ALONG D1719 TO THOLWETHU, JRN RIGHT PASS TWASANA HOSPITAL, ITE UMFOLOZI GARAGE, GLUCKSTADT, T TO PLAZA TAXI RANK AND RETURN V	NHLAZA	TSHE STORE, TO JOI IE TO JOIN EAST STR	N R34 AND TURN RIGHT EET TURN RIGHT 1/4KM,
12.7		TURN RIG TURN RIG CHURCH ROAD TO		ILAZATS SLUCKST T TO PLA	HE STORE AND PROC ADT, LENJANE TO JC AZA TAXI RANK AND F	CEED TO JOIN R34 AND DIN EAST STREET TO RETURN WITH THE SAME
12.8		ALONG D	TART POINT FROM GWEBU ROAD ALON 304, D37, D42, P14-4 TO D34-3 TO JOIN E KM, TURN LEFT TO PLAZA TAXI RANK /	EAST STR	REET AND JOIN CHUP	RCH STREET, TURN
12.9	_		ADT TO EMONDLO			
			UCKSTADT RANK P219 PASS TO JOIN R TAXI RANK THEN RETURN TO THE SAM			



transport

Department: Transport **Province of KwaZulu-Natal** 



**REGION: ALL** 

**12.10** GLUCKSTADT TO GERMINSTON.

FROM GLUCKSTADT TAXI RANK P219 PASS TO JOIN R34 AND TURN RIGHT TO DUNDEE ROAD BYPASS,RTI TURN LEFT INTO R33 TURN RIGHT TO BLOOD RIVER R34 PAS UTRECHT,TURN RIGHT TO N11,PROCEED TO MAJUBA AND PASS ALONG THE SAME NATIONAL ROAD TO CHARLESTOWN VOLKRUST,TURN RIGHT TO R23 TO R23 TO PAREKOP,PASS PLAT RAND TO STANDERTON STOP FOR REFRESHMWNTS STAND R23,GRAYLING STAND TO BALFOUR TO HEIDELBURG,TURN RIHGT TO N3 AND TURN LEFT TO M43 BARRY MARIOUS ROAD VOLSLOORUS TAXI RANK TURN TO N3 AND TURN LEFT JOIN M2 TURN TO REFINERY BOARD TURN LEFT TO JACK STREET,TURN RIGHT TO RAILWAY STREET AND TURN LEFT TO GERMISTON TAXI RANK AND RETURN TO GLUCKSTADT TAXI RANK.

# **CONTINUES ON PAGE 130 - PART 2**

This gazette is also available free online at www.gpwonline.co.za



KwaZulu-Natal Province KwaZulu-Natal Provinsie

ISIFUNDAZWE SAKWAZULU-NATALI

# Provincial Gazette • Provinsiale Koerant • Igazethi Yesifundazwe


(Registered at the post office as a newspaper) • (As 'n nuusblad by die poskantoor geregistreer) (Irejistiwee njengephephandaba eposihhovisi)

#### PIETERMARITZBURG

Vol. 11

10 AUGUST 2017 10 AUGUSTUS 2017 10 KUNCWABA 2017 No. 1866

PART2 OF 2



# MUNICIPAL NOTICES • MUNISIPALE KENNISGEWINGS

#### MUNICIPAL NOTICE 106 OF 2017

#### **UMVOTI MUNICIPALITY**

#### ASSESSMENT OF RATES 2017/2018

Notice is hereby given in accordance with section 24 of the Municipal Finance Management Act, Act 56 of 2003 read together with section 75A of the Municipal Systems Act, act 32 of 2000 and section 14 of the Municipal Property Rates Act, Act 6 of 2004 as amended that council by resolution has assessed and approved the Rates and Tariffs as follows:

#### <u>UMVOTI MUNICIPALITY : RATE TARIFFS FOR</u> 2017/2018 FINANCIAL YEAR

<u>2017/2018 FINANCIAL YEAR</u>				
<b>Category of Property</b>	Cents in the Rand			
	Value			
Residential	1.64(ONE POINT SIX			
	FOUR)			
Sectional Title	1.64(ONE POINT SIX			
Residential	FOUR)			
Commercial	2.42 (TWO POINT			
	TWO FOUR)			
Industrial	1.64(ONE POINT SIX			
	FOUR)			
All agricultural	0.41(ZERO POINT			
	FOUR ONE)			
Communal Property	0.41(ZERO POINT			
	FOUR ONE)			
<b>Communal Property</b>	0.41(ZERO POINT			
Associations	FOUR ONE)			
Institutional	1.64(ONE POINT SIX			
	FOUR)			
National Monuments	1.64(ONE POINT SIX			
	FOUR)			
Municipal	1.64(ONE POINT SIX			
	FOUR)			
Public Benefit	0.41(ZERO POINT			
Organizations	FOUR ONE)			
	Category of PropertyResidentialSectional Title ResidentialCommercialIndustrialAll agriculturalCommunal Property AssociationsInstitutionalNational MonumentsMunicipalPublic Benefit			

12	Public Service	0.41(ZERO POINT
	Infrastructure	FOUR ONE)
13	Special Purpose	1.64(ONE POINT SIX
		FOUR)
14	State owned	2.42 (TWO POINT
		TWO FOUR)
15	Place of Worship	1.64(ONE POINT SIX
		FOUR)
16	Properties leased by	1.64(ONE POINT SIX
	the Municipality	FOUR)

The following rates rebates shall be granted on the assessed rates

UMVOTI MUNICIPALITY : RATES RELIEF FOR THE FINANCIAL YEAR 2017/2018						
Category of Property	Category of Owner	Impermissible in terms of S17 of the MPRA	Rebate	Reduction in value before rating	Exemption from Rates	Phasing In Discount of rates in terms of section 21
Residential		R15,000 reduction before rating		R60,000		
Sectional Title Residential		R15,000 reduction before rating		R60,000		
Agricultural and small holdings			20%			
Institutional					100%	100% discount of the assessed rates
National Monuments					100%	
Municipal					100%	
Public Benefit Organizations					100%	
Public Service		The first 30% of the value			100%	

Infrastructure			
Place of	100%		
Worship			
Owners of	100%		
Property			
registered as			
Indigents			
Owners of	60%		
property			
registered as			
Pensioners			
(R6000			
income limit,			
unlimited			
Market value)			

#### **TARRIFF OF CHARGES**

All Municipal Tariff of charges has been amended and will lie open for inspection at the office of the Municipal Manager, Budget and Treasury Office, Municipal Web Site and the Library together with the 2017/2018 Capital and Operating budget, during office hours 08:00 am to 16:30 from Monday to Friday.

Rates will be levied in 11 equal installments commencing with the August billing with the final installment being raised in June 2018.

All accounts are due and payable within 12 days from date of account and interest will be raised on all outstanding amounts at a rate of 1.5% per month. Disconnection will follow thereafter and the onus is upon the consumer to ensure that accounts are paid by due date as council does not accept any responsibility of warning notices not being delivered prior to disconnection.

Prepaid clients who goes into arrears with their rates and refuse accounts will be blocked from purchasing any prepaid electricity until their accounts are fully settled.

The English text is considered the correct publication in the event of any errors or omissions.

Mr M F Maphanga Acting Municipal Manager Notice 4134

3–10

#### MUNICIPAL NOTICE 107 OF 2017

<u>Final budget and Medium Term Revenue & Expenditure Framework for 2017/18</u> <u>term</u>

- The first R15 000 of the market value of a property used for residential purposes is excluded from the rate-able value (Section 17(h) of the MPRA). In addition to this rebate a 30 per cent rebate will be granted on all residential properties (including state owned residential properties);
- 100 per cent rebate will be granted to registered indigents in terms of the Indigent
   Policy;

The categories of rate-able properties for purposes of levying rates and the proposed rates for the 2017/18 financial year based on a 6.4% increase from 1 July 2017 is contained below:

Category	Proposed Tariff (1 July 2017)	Current Tariff (1 July 2016)
	С	С
Residential property (Rebate - 30%)	0.0155	0.0146
Agricultural land	0.0038	0.00365
Public Service Infrastructure	0.0038	0.00365
Business property	0.0312	0.0293
Commercial property	0.0312	0.0293
Industrial property	0.0312	0.0293
Mining land	0.0312	0.0293
Vacant land Business	0.0588	0.0553
Vacant Land Residential	0.0155	-
Indigent property	•	
Specialised NMP	0.0155	. 0.0146
Municipal property	Nil	Nil

#### Table 4 Comparison of proposed rates to be levied for the 2017/18 financial year:

\$

This gazette is also available free online at www.gpwonline.co.za

Printed by and obtainable from the Government Printer, Bosman Street, Private Bag X85, Pretoria, 0001. Contact Centre Tel: 012-748 6200. eMail: info.egazette@gpw.gov.za Publications: Tel: (012) 748 6053, 748 6061, 748 6065