

KwaZulu-Natal Province KwaZulu-Natal Provinsie

ISIFUNDAZWE SAKWAZULU-NATALI

Provincial Gazette • Provinsiale Koerant • Igazethi Yesifundazwe


(Registered at the post office as a newspaper) • (As 'n nuusblad by die poskantoor geregistreer) (Irejistiwee njengephephandaba eposihhovisi)

PIETERMARITZBURG

Vol. 11

14 SEPTEMBER 2017 14 SEPTEMBER 2017 14 KUMANDULO 2017 No. 1876

PART1 OF 2



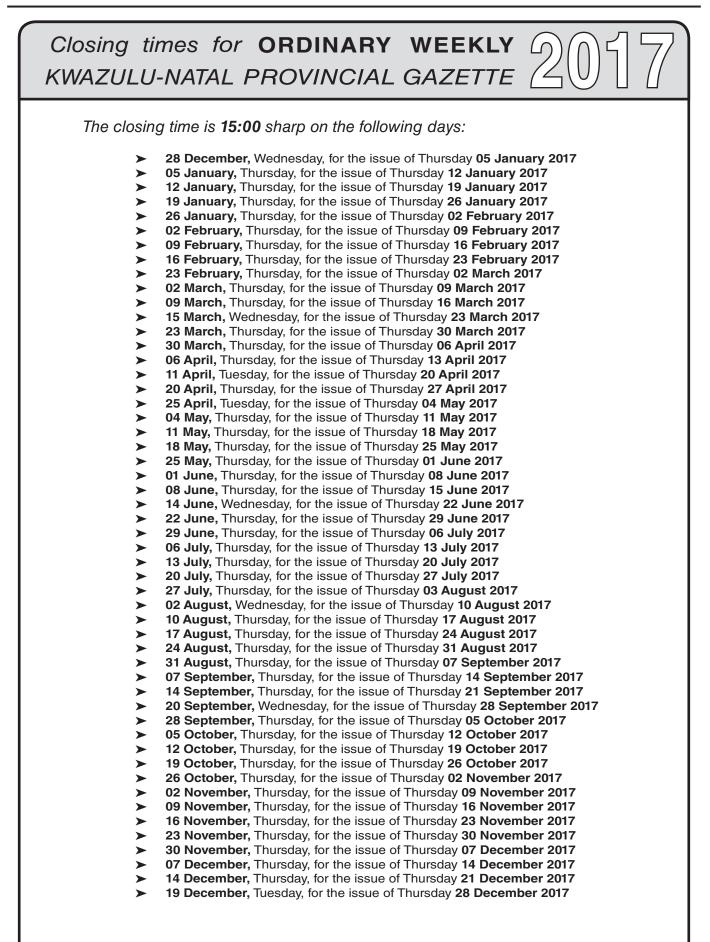
IMPORTANT NOTICE:

THE GOVERNMENT PRINTING WORKS WILL NOT BE HELD RESPONSIBLE FOR ANY ERRORS THAT MIGHT OCCUR DUE TO THE SUBMISSION OF INCOMPLETE / INCORRECT / ILLEGIBLE COPY.

NO FUTURE QUERIES WILL BE HANDLED IN CONNECTION WITH THE ABOVE.

CONTENTS

		Gazette	Page
		No.	No.
	GENERAL NOTICES • ALGEMENE KENNISGEWINGS		
35 35	KZN Gaming and Betting Act (8/2010): Various licensees received from the applicants mentioned below KZN Dobbelary en Weddery (8/2010): Verskeie lisensies ontvang van die ondergemelde aansoekers	1876 1876	11 14
	PROVINCIAL NOTICES • PROVINSIALE KENNISGEWINGS		
101	Local Government: Municipal Property Rates Act, 2004: Inkosi Langalibalele Local Municipality Municipal Property Rates By-law	1876	19
102	Local Government: Municipal Structures Act (117/1998): By-election in Wards 10 and 28 of the Ray Nkonyeni Municipality	1876	23
102	Plaaslike Regering: Munisipale Strukture (117/1998): Tussenverkiesing in Wyk 10 en 28 van die Ray Nkonyeni Munisipaliteit	1876	23
103 103	Local Government: Municipal Structures Act (117/1998): By-election in Ward 2 of the Richmond Municipality Plaaslike Regering: Munisipale Strukture (117/1998): Tussenverkiesing in Wyk 2 van die Richmond	1876	24
	Munisipaliteit	1876	24
47	Road Carrier Permit: KwaZulu-Natal	1876	25
	MUNICIPAL NOTICES • MUNISIPALE KENNISGEWINGS		
117	Local Government: Municipal Systems Act (32/2000): Extension period for applications for rebates and discount: 2017/2018 financial year	1876	173



LIST OF TARIFF RATES FOR PUBLICATION OF NOTICES COMMENCEMENT: 1 APRIL 2016

NATIONAL AND PROVINCIAL

Notice sizes for National, Provincial & Tender gazettes 1/4, 2/4, 3/4, 4/4 per page. Notices submitted will be charged at R1000 per full page, pro-rated based on the above categories.

Pricing for National, Provincial - Variable Priced Notices						
Notice Type Page Space New Price (R)						
Ordinary National, Provincial	1/4 - Quarter Page	250.00				
Ordinary National, Provincial	2/4 - Half Page	500.00				
Ordinary National, Provincial	3/4 - Three Quarter Page	750.00				
Ordinary National, Provincial	4/4 - Full Page	1000.00				

EXTRA-ORDINARY

All Extra-ordinary National and Provincial gazette notices are non-standard notices and attract a variable price based on the number of pages submitted.

The pricing structure for National and Provincial notices which are submitted as **Extra ordinary submissions** will be charged at **R3000** per page.

The **Government Printing Works** (**GPW**) has established rules for submitting notices in line with its electronic notice processing system, which requires the use of electronic *Adobe* Forms. Please ensure that you adhere to these guidelines when completing and submitting your notice submission.

CLOSING TIMES FOR ACCEPTANCE OF NOTICES

- 1. The *Government Gazette* and *Government Tender Bulletin* are weekly publications that are published on Fridays and the closing time for the acceptance of notices is strictly applied according to the scheduled time for each gazette.
- 2. Please refer to the Submission Notice Deadline schedule in the table below. This schedule is also published online on the Government Printing works website <u>www.gpwonline.co.za</u>

All re-submissions will be subject to the standard cut-off times. All notices received after the closing time will be rejected.

Government Gazette Type	Publication Frequency	Publication Date	Submission Deadline	Cancellations Deadline
National Gazette	Weekly	Friday	Friday 15h00 for next Friday	Tuesday, 15h00 - 3 days prior to publication
Regulation Gazette	Weekly	Friday	Friday 15h00, to be published the following Friday	Tuesday, 15h00 - 3 days prior to publication
Petrol Price Gazette	As required	First Wednesday of the month	One week before publication	3 days prior to publication
Road Carrier Permits	Weekly	Friday	Thursday 15h00, to be published the following Friday	3 days prior to publication
Unclaimed Monies (justice, labour or lawyers)	January / As required 2 per year	Any	15 January / As required	3 days prior to publication
Parliament (acts, white paper, green paper)	As required	Any		3 days prior to publication
Manuals	As required	Any	None	None
State of Budget (National Treasury)	Monthly	Any	7 days prior to publication	3 days prior to publication
Legal Gazettes A, B and C	Weekly	Friday	One week before publication	Tuesday, 15h00 - 3 days prior to publication
Tender Bulletin	Weekly	Friday	Friday 15h00 for next Friday	Tuesday, 15h00 - 3 days prior to publication
Gauteng	Weekly	Wednesday	Two weeks before publication	3 days after submission deadline
Eastern Cape	Weekly	Monday	One week before publication	3 days prior to publication
Northern Cape	Weekly	Monday	One week before publication	3 days prior to publication
North West	Weekly	Tuesday	One week before publication	3 days prior to publication
KwaZulu-Natal	Weekly	Thursday	One week before publication	3 days prior to publication
Limpopo	Weekly	Friday	One week before publication	3 days prior to publication
Mpumalanga	Weekly	Friday	One week before publication	3 days prior to publication
Gauteng Liquor License Gazette	Monthly	Wednesday before the First Friday of the month	Two weeks before publication	3 days after submission deadline
Northern Cape Liquor License Gazette	Monthly	First Friday of the month	Two weeks before publication	3 days after submission deadline
National Liquor License Gazette	Monthly	First Friday of the month	Two weeks before publication	3 days after submission deadline
Mpumalanga Liquor License Gazette	2 per month	Second & Fourth Friday	One week before	3 days prior to publication

EXTRAORDINARY GAZETTES

3. *Extraordinary Gazettes* can have only one publication date. If multiple publications of an *Extraordinary Gazette* are required, a separate Z95/Z95Prov *Adobe* Forms for each publication date must be submitted.

NOTICE SUBMISSION PROCESS

- 4. Download the latest *Adobe* form, for the relevant notice to be placed, from the **Government Printing Works** website <u>www.gpwonline.co.za</u>.
- 5. The *Adobe* form needs to be completed electronically using *Adobe Acrobat / Acrobat Reader*. Only electronically completed *Adobe* forms will be accepted. No printed, handwritten and/or scanned *Adobe* forms will be accepted.
- 6. The completed electronic *Adobe* form has to be submitted via email to <u>submit.egazette@gpw.gov.za</u>. The form needs to be submitted in its original electronic *Adobe* format to enable the system to extract the completed information from the form for placement in the publication.
- 7. Every notice submitted **must** be accompanied by an official **GPW** quotation. This must be obtained from the *eGazette* Contact Centre.
- 8. Each notice submission should be sent as a single email. The email **must** contain **all documentation relating to a particular notice submission**.
 - 8.1. Each of the following documents must be attached to the email as a separate attachment:
 - 8.1.1. An electronically completed Adobe form, specific to the type of notice that is to be placed.
 - 8.1.1.1. For National *Government Gazette* or *Provincial Gazette* notices, the notices must be accompanied by an electronic Z95 or Z95Prov *Adobe* form
 - 8.1.1.2. The notice content (body copy) **MUST** be a separate attachment.
 - 8.1.2. A copy of the official **Government Printing Works** quotation you received for your notice . (*Please see Quotation section below for further details*)
 - 8.1.3. A valid and legible Proof of Payment / Purchase Order: **Government Printing Works** account customer must include a copy of their Purchase Order. **Non-Government Printing Works** account customer needs to submit the proof of payment for the notice
 - 8.1.4. Where separate notice content is applicable (Z95, Z95 Prov and TForm 3, it should **also** be attached as a separate attachment. (*Please see the Copy Section below, for the specifications*).
 - 8.1.5. Any additional notice information if applicable.
- 9. The electronic *Adobe* form will be taken as the primary source for the notice information to be published. Instructions that are on the email body or covering letter that contradicts the notice form content will not be considered. The information submitted on the electronic *Adobe* form will be published as-is.
- 10. To avoid duplicated publication of the same notice and double billing, Please submit your notice ONLY ONCE.
- 11. Notices brought to **GPW** by "walk-in" customers on electronic media can only be submitted in *Adobe* electronic form format. All "walk-in" customers with notices that are not on electronic *Adobe* forms will be routed to the Contact Centre where they will be assisted to complete the forms in the required format.
- 12. Should a customer submit a bulk submission of hard copy notices delivered by a messenger on behalf of any organisation e.g. newspaper publisher, the messenger will be referred back to the sender as the submission does not adhere to the submission rules.

QUOTATIONS

- 13. Quotations are valid until the next tariff change.
 - 13.1. Take note: GPW's annual tariff increase takes place on 1 April therefore any quotations issued, accepted and submitted for publication up to 31 March will keep the old tariff. For notices to be published from 1 April, a quotation must be obtained from GPW with the new tariffs. Where a tariff increase is implemented during the year, GPW endeavours to provide customers with 30 days' notice of such changes.
- 14. Each quotation has a unique number.
- 15. Form Content notices must be emailed to the eGazette Contact Centre for a quotation.
 - 15.1. The *Adobe* form supplied is uploaded by the Contact Centre Agent and the system automatically calculates the cost of your notice based on the layout/format of the content supplied.
 - 15.2. It is critical that these *Adobe* Forms are completed correctly and adhere to the guidelines as stipulated by **GPW**.

16. APPLICABLE ONLY TO GPW ACCOUNT HOLDERS:

- 16.1. GPW Account Customers must provide a valid GPW account number to obtain a quotation.
- 16.2. Accounts for **GPW** account customers **must** be active with sufficient credit to transact with **GPW** to submit notices.
 - 16.2.1. If you are unsure about or need to resolve the status of your account, please contact the **GPW** Finance Department prior to submitting your notices. (If the account status is not resolved prior to submission of your notice, the notice will be failed during the process).

17. APPLICABLE ONLY TO CASH CUSTOMERS:

- 17.1. Cash customers doing **bulk payments** must use a **single email address** in order to use the **same proof of payment** for submitting multiple notices.
- 18. The responsibility lies with you, the customer, to ensure that the payment made for your notice(s) to be published is sufficient to cover the cost of the notice(s).
- 19. Each quotation will be associated with one proof of payment / purchase order / cash receipt.
 - 19.1. This means that the quotation number can only be used once to make a payment.

COPY (SEPARATE NOTICE CONTENT DOCUMENT)

- 20. Where the copy is part of a separate attachment document for Z95, Z95Prov and TForm03
 - 20.1. Copy of notices must be supplied in a separate document and may not constitute part of any covering letter, purchase order, proof of payment or other attached documents.

The content document should contain only one notice. (You may include the different translations of the same notice in the same document).

20.2. The notice should be set on an A4 page, with margins and fonts set as follows:

Page size = A4 Portrait with page margins: Top = 40mm, LH/RH = 16mm, Bottom = 40mm; Use font size: Arial or Helvetica 10pt with 11pt line spacing;

Page size = A4 Landscape with page margins: Top = 16mm, LH/RH = 40mm, Bottom = 16mm; Use font size: Arial or Helvetica 10pt with 11pt line spacing;

CANCELLATIONS

- 21. Cancellation of notice submissions are accepted by GPW according to the deadlines stated in the table above in point 2. Non-compliance to these deadlines will result in your request being failed. Please pay special attention to the different deadlines for each gazette. Please note that any notices cancelled after the cancellation deadline will be published and charged at full cost.
- 22. Requests for cancellation must be sent by the original sender of the notice and must accompanied by the relevant notice reference number (N-) in the email body.

AMENDMENTS TO NOTICES

23. With effect from 01 October 2015, **GPW** will not longer accept amendments to notices. The cancellation process will need to be followed according to the deadline and a new notice submitted thereafter for the next available publication date.

REJECTIONS

- 24. All notices not meeting the submission rules will be rejected to the customer to be corrected and resubmitted. Assistance will be available through the Contact Centre should help be required when completing the forms. (012-748 6200 or email info.egazette@gpw.gov.za). Reasons for rejections include the following:
 - 24.1. Incorrectly completed forms and notices submitted in the wrong format, will be rejected.
 - 24.2. Any notice submissions not on the correct Adobe electronic form, will be rejected.
 - 24.3. Any notice submissions not accompanied by the proof of payment / purchase order will be rejected and the notice will not be processed.
 - 24.4. Any submissions or re-submissions that miss the submission cut-off times will be rejected to the customer. The Notice needs to be re-submitted with a new publication date.

APPROVAL OF NOTICES

- 25. Any notices other than legal notices are subject to the approval of the Government Printer, who may refuse acceptance or further publication of any notice.
- 26. No amendments will be accepted in respect to separate notice content that was sent with a Z95 or Z95Prov notice submissions. The copy of notice in layout format (previously known as proof-out) is only provided where requested, for Advertiser to see the notice in final Gazette layout. Should they find that the information submitted was incorrect, they should request for a notice cancellation and resubmit the corrected notice, subject to standard submission deadlines. The cancellation is also subject to the stages in the publishing process, i.e. If cancellation is received when production (printing process) has commenced, then the notice cannot be cancelled.

GOVERNMENT PRINTER INDEMNIFIED AGAINST LIABILITY

- 27. The Government Printer will assume no liability in respect of-
 - 27.1. any delay in the publication of a notice or publication of such notice on any date other than that stipulated by the advertiser;
 - 27.2. erroneous classification of a notice, or the placement of such notice in any section or under any heading other than the section or heading stipulated by the advertiser;
 - 27.3. any editing, revision, omission, typographical errors or errors resulting from faint or indistinct copy.

LIABILITY OF ADVERTISER

28. Advertisers will be held liable for any compensation and costs arising from any action which may be instituted against the Government Printer in consequence of the publication of any notice.

CUSTOMER INQUIRIES

Many of our customers request immediate feedback/confirmation of notice placement in the gazette from our Contact Centre once they have submitted their notice – While **GPW** deems it one of their highest priorities and responsibilities to provide customers with this requested feedback and the best service at all times, we are only able to do so once we have started processing your notice submission.

GPW has a 2-working day turnaround time for processing notices received according to the business rules and deadline submissions.

Please keep this in mind when making inquiries about your notice submission at the Contact Centre.

- 29. Requests for information, quotations and inquiries must be sent to the Contact Centre ONLY.
- 30. Requests for Quotations (RFQs) should be received by the Contact Centre at least **2 working days** before the submission deadline for that specific publication.

PAYMENT OF COST

- 31. The Request for Quotation for placement of the notice should be sent to the Gazette Contact Centre as indicated above, prior to submission of notice for advertising.
- 32. Payment should then be made, or Purchase Order prepared based on the received quotation, prior to the submission of the notice for advertising as these documents i.e. proof of payment or Purchase order will be required as part of the notice submission, as indicated earlier.
- 33. Every proof of payment must have a valid **GPW** quotation number as a reference on the proof of payment document.
- 34. Where there is any doubt about the cost of publication of a notice, and in the case of copy, an enquiry, accompanied by the relevant copy, should be addressed to the Gazette Contact Centre, **Government Printing Works**, Private Bag X85, Pretoria, 0001 email: <u>info.egazette@gpw.gov.za</u> before publication.
- 35. Overpayment resulting from miscalculation on the part of the advertiser of the cost of publication of a notice will not be refunded, unless the advertiser furnishes adequate reasons why such miscalculation occurred. In the event of underpayments, the difference will be recovered from the advertiser, and future notice(s) will not be published until such time as the full cost of such publication has been duly paid in cash or electronic funds transfer into the **Government Printing Works** banking account.
- 36. In the event of a notice being cancelled, a refund will be made only if no cost regarding the placing of the notice has been incurred by the **Government Printing Works**.
- 37. The **Government Printing Works** reserves the right to levy an additional charge in cases where notices, the cost of which has been calculated in accordance with the List of Fixed Tariff Rates, are subsequently found to be excessively lengthy or to contain overmuch or complicated tabulation.

PROOF OF PUBLICATION

- 38. Copies of any of the *Government Gazette* or *Provincial Gazette* can be downloaded from the **Government Printing Works** website <u>www.gpwonline.co.za</u> free of charge, should a proof of publication be required.
- 39. Printed copies may be ordered from the Publications department at the ruling price. The **Government Printing Works** will assume no liability for any failure to post or for any delay in despatching of such *Government Gazette*(s).

GOVERNMENT PRINTING WORKS CONTACT INFORMATION

Physical Address:	Postal Address:	GPW Banking Details:
Government Printing Works	Private Bag X85	Bank: ABSA Bosman Street
149 Bosman Street	Pretoria	Account No.: 405 7114 016
Pretoria	0001	Branch Code: 632-005
For Gazette and Notice submiss	ions: Gazette Submissions:	E-mail: submit.egazette@gpw.gov.za
For queries and quotations, con	tact: Gazette Contact Centre:	E-mail: info.egazette@gpw.gov.za
		Tel: 012-748 6200
Contact person for subscribers:	Mrs M. Toka:	E-mail: subscriptions@gpw.gov.za
		Tel: 012-748-6066 / 6060 / 6058
		Fax: 012-323-9574

GENERAL NOTICES • ALGEMENE KENNISGEWINGS

NOTICE 35 OF 2017



KWAZULU-NATAL GAMING AND BETTING BOARD

NOTICE OF APPLICATIONS RECEIVED FOR

1. ACQUISITION OF INDIRECT FINANCIAL INTERESTS IN VARIOUS LICENSEES OF THE BOARD

In terms of Section 54 of the KZN Gaming and Betting Act, 2010 (Act No.8 of 2010) read with Regulation 14 of the Regulations published under the KZN Gaming and Betting Act, 2010 (Act No.8 of 2010, notice is hereby given of applications to acquire a controlling financial interest in various Licensees received from each of the applicants mentioned below:

APPLICANT	CURRENT INDIRECT INTEREST HELD	INDIRECT PERCENTAGE INTEREST SOUGHT	LICENSEE	LICENCE CATEGORY
	5.3%	1.64%	Vukani Gaming Kwazulu-Natal (Pty) Ltd t/a V-Slots: Office 1 Penthouse Level, Gateway Autocity, Umhlanga, Durban	Route Operator
Riverprops 47 Proprietary Ltd: 4 Stirling Street	5.3%	1.64%	Luck At It KZN (Pty) Ltd t/a Luck @ It: Office 2A, 3rd Floor Gateway Autocity, Umhlanga, Durban	Route Operator
Zonnebloem Western Cape 7925	5.3%	1.64%	Galaxy Bingo KwaZulu-Natal (Pty) Ltd: First Floor, 100 on Armstrong, Armstrong Road, La Lucia, Durban	Bingo Operator
	5.3%	1.64%	Galaxy Bingo Amanzimtoti (Pty) Ltd: Shop 523 Galleria Shopping Centre, Corner Moss Kolnik and Arbour Roads, Umbonginwini, Amanzimtoti	Bingo Operator
	5.3%	1.64%	Galaxy Bingo Empangeni (Pty) Ltd: Shop 128 Sanlam Centre, 335 Maxwell Street, Empangeni	Bingo Operator
	5.3%	1.64%	Galaxy Bingo South Coast (Pty) Ltd: Shop 00B, South Coast Mall, Old Izotsha Road, Shelley Beach, Port Shepstone	Bingo Operator
	5.3%	1.64%	Galaxy Bingo Pavilion (Pty) Ltd: The Pavilion, Jack Maartens Drive, Westville, Durban	Bingo Operator
	5.3%	1.64%	Galaxy Bingo Gateway (Pty) Ltd: Shop G009, F005 & F010 Gateway Theatre of Shopping, 01 Palm Boulevard, Umhlanga Ridge, Durban	Bingo Operator
	5.3%	1.64%	Galaxy Bingo Midlands (Pty) Ltd: Shop 7 Brookside Shopping Mall, Corner Chota Motala & N3 Highway, Pietermaritzburg	Bingo Operator

Ronaldgate (Pty) Ltd: 4 Stirling Street Zonnebloem	0%	9.26%	Vukani Gaming Kwazulu-Natal (Pty) Ltd t/a V-Slots: Office 1 Penthouse Level, Gateway Autocity, Umhlanga, Durban	Route Operator
Western Cape 7925	0%	9.26%	Luck At It KZN (Pty) Ltd t/a Luck @ It: Office 2A, 3rd Floor Gateway Autocity, Umhlanga, Durban	Route Operator
	0%	9.26%	Galaxy Bingo KwaZulu-Natal (Pty) Ltd: First Floor, 100 on Armstrong, Armstrong Road, La Lucia, Durban	Bingo Operator
	0%	9.26%	Galaxy Bingo Amanzimtoti (Pty) Ltd: Shop 523 Galleria Shopping Centre, Corner Moss Kolnik and Arbour Roads, Umbongintwini, Amanzimtoti	Bingo Operator
	0%	9.26%	Galaxy Bingo Empangeni (Pty) Ltd: Shop 128 Sanlam Centre, 335 Maxwell Street, Empangeni	Bingo Operator
	0%	9.26%	Galaxy Bingo South Coast (Pty) Ltd: Shop 00B, South Coast Mall, Old Izotsha Road, Shelley Beach, Port Shepstone	Bingo Operator
	0%	9.26%	Galaxy Bingo Pavilion (Pty) Ltd: The Pavilion, Jack Maartens Drive, Westville, Durban	Bingo Operator
	0%	9.26%	Galaxy Bingo Gateway (Pty) Ltd: Shop G009, F005 & F010 Gateway Theatre of Shopping, 01 Palm Boulevard, Umhlanga Ridge, Durban	Bingo Operator
	0%	9.26%	Galaxy Bingo Midlands (Pty) Ltd: Shop 7 Brookside Shopping Mall, Corner Chota Motala & N3 Highway, Pietermaritzburg	Bingo Operator

3. Public inspection of application

The above mentioned applications will, subject to any ruling by the Board to the contrary in accordance with the provisions of section 34 of the KwaZulu-Natal Gaming and Betting Act, 2010 (Act No. 08 of 2010), be open for public inspection at the offices of the Board at the address mentioned below for the period from 14 September 2017 to 12 October 2017.

The KZN Gaming & Betting Board Ground Floor (South Tower) Room G135 Natalia Building 330 Langalibalele Street PIETERMARITZBURG, 3201

4. Invitation to lodge representations

Interested persons are hereby invited to lodge any representations in respect of the application by no later than 16:00 on 12 October 2017. Representations should be in writing and must contain at least the following information:

- (a) The name of the applicant to whom the representations relate
- (b) The ground(s) on which representations are made.
- The name, address and telephone number of the person submitting the representations. (c)

(d) An indication as to whether or not the person making the representations wishes to make oral representations when the Board hears the application.

Any representations that do not contain all of the information referred to in paragraph 3 above, will be deemed not to have been lodged with the Board and will not be considered by the Board.

Representations should be addressed to:

The Chief Executive Officer KwaZulu-Natal Gaming and Betting Board Private Bag X9102 PIETERMARITZBURG 3200

or faxed to: (033) 3427853.

KENNISGEWING 35 VAN 2017

KWAZULU-NATAL DOBBELARY EN WEDDERY RAAD

1. FINANSIELE BELANGSTELLINGS IN 'N LISENSIE TE VERKRY

In terme van Artikel 54 van die KZN Dobbelary en Weddery, 2010 (Wet No.8 van 2010) saamgelees met Regulasie 14 van die onder die KZN Dobbelary en Weddery, regulasies 2010, kennisgewing word hiermee gegee van die aansoeke om 'n finansiële belang in verskeie Lisensiehouer te bekom ontvang van die onder gedemde aansoeker jhbv

APPLIKAANT	HUIDIGE INDIREKTE BELANG GEHOU	INDIREKTE PERSENTASIE BELANG HET	LISENSIE	LISENSIE KATEGORIE
	5.3%	1.64%	Vukani Gaming Kwazulu-Natal (Pty) Ltd t/a V-Slots: Office 1 Penthouse Level, Gateway Autocity, Umhlanga, Durban	Route Operator
Riverprops 47 Proprietary Ltd: 4 Stirling Street	5.3%	1.64%	Luck At It KZN (Pty) Ltd t/a Luck @ It: Office 2A, 3rd Floor Gateway Autocity, Umhlanga, Durban	Route Operator
Zonnebloem Western Cape 7925	5.3%	1.64%	Galaxy Bingo KwaZulu-Natal (Pty) Ltd: First Floor, 100 on Armstrong, Armstrong Road, La Lucia, Durban	Bingo Operator
	5.3%	1.64%	Galaxy Bingo Amanzimtoti (Pty) Ltd: Shop 523 Galleria Shopping Centre, Corner Moss Kolnik and Arbour Roads, Umbongintwini, Amanzimtoti	Bingo Operator
	5.3%	1.64%	Galaxy Bingo Empangeni (Pty) Ltd: Shop 128 Sanlam Centre, 335 Maxwell Street, Empangeni	Bingo Operator
	5.3%	1.64%	Galaxy Bingo South Coast (Pty) Ltd: Shop 00B, South Coast Mall, Old Izotsha Road, Shelley Beach, Port Shepstone	Bingo Operator
	5.3%	1.64%	Galaxy Bingo Pavilion (Pty) Ltd: The Pavilion, Jack Maartens Drive, Westville, Durban	Bingo Operator
	5.3%	1.64%	Galaxy Bingo Gateway (Pty) Ltd: Shop G009, F005 & F010 Gateway Theatre of Shopping, 01 Palm Boulevard, Umhlanga Ridge, Durban	Bingo Operator
	5.3%	1.64%	Galaxy Bingo Midlands (Pty) Ltd: Shop 7 Brookside Shopping Mall, Corner Chota Motala & N3 Highway, Pietermaritzburg	Bingo Operator

Ronaldgate (Pty) Ltd: 4 Stirling Street Zonnebloem	0%	9.26%	Vukani Gaming Kwazulu-Natal (Pty) Ltd t/a V-Slots: Office 1 Penthouse Level, Gateway Autocity, Umhlanga, Durban	Route Operator
7925	0%	9.26%	Luck At It KZN (Pty) Ltd t/a Luck @ It: Office 2A, 3rd Floor Gateway Autocity, Umhlanga, Durban	Route Operator
	0%	9.26%	Galaxy Bingo KwaZulu-Natal (Pty) Ltd: First Floor, 100 on Armstrong, Armstrong Road, La Lucia, Durban	Bingo Operator
	0%	9.26%	Galaxy Bingo Amanzimtoti (Pty) Ltd: Shop 523 Galleria Shopping Centre, Corner Moss Kolnik and Arbour Roads, Umbongintwini, Amanzimtoti	Bingo Operator
	0%	9.26%	Galaxy Bingo Empangeni (Pty) Ltd: Shop 128 Sanlam Centre, 335 Maxwell Street, Empangeni	Bingo Operator
	0%	9.26%	Galaxy Bingo South Coast (Pty) Ltd: Shop 00B, South Coast Mall, Old Izotsha Road, Shelley Beach, Port Shepstone	Bingo Operator
	0%	9.26%	Galaxy Bingo Pavilion (Pty) Ltd: The Pavilion, Jack Maartens Drive, Westville, Durban	Bingo Operator
	0%	9.26%	Galaxy Bingo Gateway (Pty) Ltd: Shop G009, F005 & F010 Gateway Theatre of Shopping, 01 Palm Boulevard, Umhlanga Ridge, Durban	Bingo Operator
	0%	9.26%	Galaxy Bingo Midlands (Pty) Ltd: Shop 7 Brookside Shopping Mall, Corner Chota Motala & N3 Highway, Pietermaritzburg	Bingo Operator

3. Openbare inspeksie van aansoek

Die aansoek lê, behoudens enige teenstrydige reëling deur die raad in ooreenstemming met die bepalings van artikel 34 van die KwaZulu-Natal Dobbelary en Weddery Wet, 2010 (Wet No. 08 van 2010), vir openbare inspeksie ter insae by die kantoor van die Raad by die ondergemelde adres vir die tydperk van **14 September 2017 tot 12 Oktober 2017.**

KwaZulu-Natal Dobbelary en Weddery Raad Grondvloer (Suid Toring) Kamer G135 Natalia Gebou Langalibalele straat 330 Pietermaritzburg 3200

4. Uitnodiging om vertoë te rig

Belanghebbende persone word hierby uitgenooi om enige vertoë ten opsigte van die aansoeker te rig teen nie later as **16:00** op **12 Oktober 2017.** Vertoë moet skriftelik geskied en moet minstens die volgende inligting bevat:

- (a) Die naam van die aansoeker waarop die vertoë betrekking het;
- (b) Die grond(e) waarop die vertoë berus;
- (c) Die naam, adres en telefoonnommer van die persoon wat die vertoë rig en

(d) 'n Aanduiding of die persoon wat die vertoë rig ook mondelikse vertoë wil rig, aldan nie, wanneer die raad die aansoek aanhoor.

Enige vertoë wat nie al die besonderhede bevat wat in paragraaf 3 vermeld word nie, sal geag word nie by die raad ingedien te wees nie en sal nie deur die raad oorweeg word nie.

Vertoë moet gerig word aan:

Die Hoof- Uitvoerende Beampte KwaZulu-Natal Dobbelary en Weddery Raad Private sak 9102 Pietermaritzburg 3200

Of per faks gestuur word na: (033) 342-7853

IBHODI YEZOKUGEMBULA YAKWAZULU-NATALI

ISAZISO NGEZICELO EZAMUKELIWE

1. SOKUHLOMULA NGOKWEZIMALI KUBANINI BAMALAYISENSI

NgokweSigaba 54 Somthetho wezokuGembula nokuBheja waKwaZulu-Natali, 2010 (uMthetho No.8 ka 2010) ufundwe kanye nomthethonqubo14 weMithethonqubo eshicilelwe ngaphansi komthetho wokuGembula nokuBheja, 2010 (uMthetho No.8 ka 2010), kukhishwa isaziso ngezicelo zokuhlomula ngokwezimali kuhlobo lwamalayisensi ahlukahlukene ezifakwe ngabafakizicelo ababalulwe ngezansi:

UMFAKISICELO	ISILINGANISO SOMHLOMULO NGOKWAMANJE	ISILINGANISO SOMHLOMULO	UMNINI WELAYISENSI ESIFUNWA NGUMFAKISICELO	UHLOBO LWELAYISENSI
	5.3%	1.64%	Vukani Gaming Kwazulu- Natal (Pty) Ltd t/a V-Slots: Office 1 Penthouse Level, Gateway Autocity, Umhlanga, Durban	Route Operator
Riverprops 47 Proprietary Ltd: 4 Stirling Street Zonnebloem	5.3%	1.64%	Luck At It KZN (Pty) Ltd t/a Luck @ It: Office 2A, 3rd Floor Gateway Autocity, Umhlanga, Durban	Route Operator
Western Cape 7925	5.3%	1.64%	Galaxy Bingo KwaZulu-Natal (Pty) Ltd: First Floor, 100 on Armstrong, Armstrong Road, La Lucia, Durban	Bingo Operator
	5.3%	1.64%	Galaxy Bingo Amanzimtoti (Pty) Ltd: Shop 523 Galleria Shopping Centre, Corner Moss Kolnik and Arbour Roads, Umbongintwini, Amanzimtoti	Bingo Operator
	5.3%	1.64%	Galaxy Bingo Empangeni (Pty) Ltd: Shop 128 Sanlam Centre, 335 Maxwell Street, Empangeni	Bingo Operator
	5.3%	1.64%	Galaxy Bingo South Coast (Pty) Ltd: Shop 00B, South Coast Mall, Old Izotsha Road, Shelley Beach, Port Shepstone	Bingo Operator
	5.3%	1.64%	Galaxy Bingo Pavilion (Pty) Ltd: The Pavilion, Jack Maartens Drive, Westville, Durban	Bingo Operator
	5.3%	1.64%	Galaxy Bingo Gateway (Pty) Ltd: Shop G009, F005 & F010 Gateway Theatre of Shopping, 01 Palm Boulevard, Umhlanga Ridge, Durban	Bingo Operator
	5.3%	1.64%	Galaxy Bingo Midlands (Pty) Ltd: Shop 7 Brookside Shopping Mall, Corner Chota Motala & N3 Highway,	Bingo Operator

			Pietermaritzburg	
Ronaldgate (Pty) Ltd: 4 Stirling Street Zonnebloem 7925	0%	9.26%	Vukani Gaming Kwazulu- Natal (Pty) Ltd t/a V-Slots: Office 1 Penthouse Level, Gateway Autocity, Umhlanga, Durban	Route Operator
	0%	9.26%	Luck At It KZN (Pty) Ltd t/a Luck @ It: Office 2A, 3rd Floor Gateway Autocity, Umhlanga, Durban	Route Operator
	0%	9.26%	Galaxy Bingo KwaZulu-Natal (Pty) Ltd: First Floor, 100 on Armstrong, Armstrong Road, La Lucia, Durban	Bingo Operator
	0%	9.26%	Galaxy Bingo Amanzimtoti (Pty) Ltd: Shop 523 Galleria Shopping Centre, Corner Moss Kolnik and Arbour Roads, Umbongintwini, Amanzimtoti	Bingo Operator
	0%	9.26%	Galaxy Bingo Empangeni (Pty) Ltd: Shop 128 Sanlam Centre, 335 Maxwell Street, Empangeni	Bingo Operator
	0%	9.26%	Galaxy Bingo South Coast (Pty) Ltd: Shop 00B, South Coast Mall, Old Izotsha Road, Shelley Beach, Port Shepstone	Bingo Operator
	0%	9.26%	Galaxy Bingo Pavilion (Pty) Ltd:The Pavilion, Jack Maartens Drive, Westville, Durban	Bingo Operator
	0%	9.26%	Galaxy Bingo Gateway (Pty) Ltd: Shop G009, F005 & F010 Gateway Theatre of Shopping, 01 Palm Boulevard, Umhlanga Ridge, Durban	Bingo Operator
	0%	9.26%	Galaxy Bingo Midlands (Pty) Ltd: Shop 7 Brookside Shopping Mall, Corner Chota Motala & N3 Highway, Pietermaritzburg	Bingo Operator

3. Ukuhlolwa kwezicelo ngumphakathi

Lezi zicelo ezibalulwe ngenhla, kuye ngokuhambisana nanoma yisiphi isinqumo seBhodi esiphikisayo ngokwezinhlinzeko zesigaba 34 soMthetho wezokuGembula nokuBheja waKwaZulu-Natali ka2010 (uMthetho No. 08 ka 2010), izicelo zizokwazi ukubonwa ngumphakathi emahhovisi eBhodi kuleli kheli elibhalwe ngezansi esikhathini esisukela kumhla zingu 14 kuMandulo 2017 kuya mhla zingu 12 kuMfumfu 2017

KwaZulu-Natal Gaming and Betting Board Ground Floor (South Tower) Room G135 Natalia Building 330 Longalibalele Street PIETERMARITZBURG 3201

4. Isimemo sokwenza izethulo

Abantu abanentshisekelo bayamenywa ukuba benze izethulo lungakadluli mhla zinga **12 kuMfumfu 2017** ngaphambi **kwehora lesine ntambama**. Izethulo kufanele zibhalwe futhi zibe nalemininingwane elandelayo:

- (a) Igama lomfakisicelo izethulo eziqondene naye;
- (b) Izizathu izethulo ezenziwa ngaphansi kwazo;
- (c) Igama, ikheli kanye nenombolo yocingo yomuntu oletha izethulo; kanye;
- (d) Nokubalula ukuthi umuntu owenza izethulo ufisa ukwenza izethulo ngomlomo uma iBhodi isilalela isicelo.

This gazette is also available free online at www.gpwonline.co.za

Noma iziphi izethulo ezingaluqukethe lonke lolu lwazi olubalulwe endimeni 3 ngenhla zizothathwa ngokuthi azikaze zethulwe kwiBhodi futhi iBhodi angeke izicubungule.

Izethulo kufanele zithunyelwe ku:

The Chief Executive Officer KwaZulu-Natal Gaming and Betting Board Private Bag X9102 PIETERMARITZBURG 3200 noma zithunyelwe ngesikhahlamezi kule nombolo: (033) 3427853

PROVINCIAL NOTICES • PROVINSIALE KENNISGEWINGS

PROVINCIAL NOTICE 101 OF 2017

Inkosi Langalibalele Local Municipality hereby, in terms of section 6 of the Local Government: Municipal Property Rates Act, 2004, has by way of Resolution no: (10.3) C30/05/2017 adopted the Municipality's Property Rates By-law set out hereunder.

Notice No. 2017/08/08 Date: 2016/08/08

INKOSI LANGALIBALELE LOCAL MUNICIPALITY MUNICIPAL PROPERTY RATES BY-LAW

PREAMBLE

WHEREAS section 229(1) of the Constitution requires a municipality to impose rates on property and surcharges on fees for the services provided by or on behalf of the municipality.

AND WHEREAS section 13 of the Municipal Systems Act read with section 162 of the Constitution require a municipality to promulgate municipal by-laws by publishing them in the gazette of the relevant province.

AND WHEREAS section 6 of the Local Government: Municipal Property Rates Act, 2004 requires a municipality to adopt by-laws to give effect to the implementation of its property rates policy; the by-laws may differentiate between the different categories of properties and different categories of owners of properties liable for the payment of rates;

NOW THEREFORE BE IT ENACTED by the Council of the Inkosi Langalibalele Local Municipality, as follows:

1. DEFINITIONS

In this by-law, any word or expression to which a meaning has been assigned in the Local Government: Municipal Property Rates Act, 2004 (Act No. 6 of 2004), shall bear the same meaning unless the context indicates otherwise.

'Municipality' means Inkosi Langalibalele Local Municipal;

'Property Rates Act' means the Local Government: Municipal Property Rates Act, 2004 (Act No 6 of 2004);

'Rates Policy' means the policy on the levying of rates on rateable properties of the Inkosi Langalibalele Local Municipal contemplated in chapter 2 of the Municipal Property Rates Act.

2. OBJECTS

The object of this by-law is to give effect to the implementation of the Rates Policy as contemplated in section 6 of the Municipal Property Rates Act.

3. ADOPTION AND IMPLEMENTATION OF RATES POLICY

- 3.1. The Municipality shall adopt and implement its Rates Policy consistent with the Municipal Property Rates Act on the levying of rates on rateable property within the jurisdiction of the municipality; and
- **3.2.** The Municipality shall not be entitled to levy rates other than in terms of its Rates Policy.

4. CONTENTS OF A RATE POLICY

The Rates Policy shall, inter alia:

2

This gazette is also available free online at www.gpwonline.co.za

4.1. Apply to all rates levied by the Municipality pursuant to the adoption of its Annual Budget;

PROVINSIALE KOERANT, 14 SEPTEMBER 2017

- 4.2. Comply with the requirements for:
 - 4.2.1. the adoption and contents of a rates policy specified in section 3 of the Act;
 - 4.2.2. the process of community participation specified in section4 of the Act; and
 - 4.2.3. the annual review of a Rates Policy specified in section 5 of the Act.
- 4.3. Provide for principles, criteria and implementation measures that are consistent with the Municipal Property Rates Act for the levying of rates which the Council may adopt; and
- 4.4. Provide for enforcement mechanisms that are consistent with the Municipal Property Rates Act and the Local Government: Municipal Systems Act, 2000 (Act No. 32 of 2000).

5. ENFORCEMENT OF THE RATES POLICY

The Municipality's Rates Policy shall be enforced through the Credit Control and Debt Collection Policy and any further enforcement mechanisms stipulated in the Act and the Municipality's Rates Policy.

6. SHORT TITLE AND COMMENCEMENT

This By-law is called the Inkosi Langalibalele Municipal Property Rates By-law, and takes effect on 1 July 2017.



RESOLUTION LEVYING PROPERTY RATES FOR THE FINANCIAL YEAR 1 JULY 2017 TO 30 JUNE 2018 Notice is hereby given in terms of section 14(1) and (2) of the Local Government Municipal Property Rets Act, 2004, that the council resolved by way of Council Resolution no (10.3) C30/05/2017 on a meeting held on the 30/05/2017 to levy the rates on property reflected the schedule below with effect from 1 July 2017.

RATE RANDAGES

Category	Impermissible	Rebate	Phasing in	Randage
Residential	R30 000.00	39.5%		0.018895
Residential Hospitality	R30 000.00	39.5%		0.018895
Commercial		As per table		0.03726
Agricultural		10.5%		0.0025
Agricultural Smallholdings		10.5%		0.0025
Public Service Infrastructure	First 30% non- rated	none	60%	0.002086
State owned		1.5%		0.03119
Industrial		As per table		0.03726
Public Benefit Organization		none		0.002068
Recreational club		26.5%		0.018895
Communal Land and CPA		36.5%		0.0045
Place of Worship				0.0000
Institutional				0.0000
Municipal				0.0000
NEMA				0.0000

RATES FOR COMMERCIAL PROPERTIES

VALUE OF PROPERTY	REBATE	
0-1.5 million	21.5%	
1.5-2.5 million	11.5%	
2.5-7.5 million	15.5%	
7.5-10 million	9.5%	
>10 million	30.5%	

REBATES FOR INDUSTRIAL PROPERTIES

VALUE OF PROPERY		REBATE
0-1 million		2.5%
1-2 million		3.5%
2-5 million		30.5%
5-36 million		26.5%
>36 million		53.5%
ADDITIONAL RELIEF		
Usage/Owner	•	Additional Rebate
Bed & Breakfast		25% upon Application
Bed & Breakfast(Manager)		20% upon Application
Pensioner		12.5% upon Application

ACTING MUNICIPAL MANAGER: P.S MKHIZE

No. 1876 23

PROVINCIAL NOTICE 102 OF 2017

DEPARTMENT OF CO-OPERATIVE GOVERNANCE AND TRADITIONAL AFFAIRS

NOTICE IN TERMS OF SECTION 25(4) OF THE LOCAL GOVERNMENT: MUNICIPAL STRUCTURES ACT, 1998: BY-ELECTION IN WARDS 10 AND 28 OF THE RAY NKONYENI MUNICIPALITY

I, Nomusa Dube-Ncube, Member of the KwaZulu-Natal Executive Council responsible for Local Government and Traditional Affairs, and after consultation with the Electoral Commission, hereby give notice under powers vested in me by section 25(4) of the Local Government: Municipal Structures Act, 1998 (Act No. 117 of 1998), that I have called a by-election in Wards 10 and 28 of the Ray Nkonyeni Municipality as a result of the vacancy that has occurred in the said Ward, and that I have set 18 October 2017 as the date for the said by-election.

Given under my hand at Durban this 31st day of July Two thousand and Seventeen.

MS N. DUBE-NCUBE, MPL Member of the Executive Council of the Province of KwaZulu-Natal responsible for local government

PROVINSIALE KENNISGEWING 102 VAN 2017

DEPARTEMENT VAN SAMEWERKENDE REGERING EN TRADISIONELE SAKE

KENNISGEWING INGEVOLGE ARTIKEL 25(4) VAN DIE WET OP PLAASLIKE REGERING: MUNISIPALE STRUKTURE, 1998: TUSSENVERKIESING IN WYK 10 EN 28 VAN DIE RAY NKONYENI MUNISIPALITEIT

Ek, Nomusa Dube-Ncube, Lid van die Uitvoerende Raad van KwaZulu-Natal verantwoordelik vir Plaaslike Regering en Tradisionele Sake, na oorlegpleging met die Verkiesingskommissie, gee hiermee kragtens die bevoegdheid aan my verleen deur artikel 25(4) van die Wet op Plaaslike Regering: Munisipale Strukture, 1998 (Wet No. 117 van 1998), kennis dat ek 'n tussenverkiesing geroep het in Wyk 10 en 28 van die Ray Nkonyeni Munisipaliteit na aanleiding van die vakature wat in die vermelde wyk ontstaan het, en dat ek 18 Oktober 2017 as die datum vir die vermelde tussenverkiesing vasgestel het.

Gegee onder my Hand te Durban op hierdie 31ste dag van Julie, Tweeduisend-en-seventien.

MEV N DUBE-NCUBE, LUR

Lid van die Uitvoerende Raad van die Provinsie van KwaZulu-Natal verantwoordelik vir Plaaslike Regering

UMNYANGO WEZOKUBUSA NGOKUBAMBISANA NEZOMDABU

ISAZISO NGOKWESIGABA 25(4) SOMTHETHO WEZINHLAKA ZOMASIPALA WOHULUMENI BASEKHAYA, 1998: UKHETHO LOKUCHIBIYELA KUWADI 10 NO 28 KUMASIPALA WASERAY NKONYENI

Mina, Nomusa Dube-Ncube, iLungu loMkhandlu oPhethe KwaZulu-Natali elibhekele ezoHulumeni baseKhaya nezoMdabu, ngemuva kokubonisana neKhomishana yoKhetho, ngalokhu ngikhipha isaziso ngokwamandla engiwanikezwe yisigaba 25(4) soMthetho weziNhlaka zoMasipala woHulumeni baseKhaya, 1998 (uMthetho No. 117 ka 1998), sokuthi kuzoba nokhetho lokuchibiyela kuWadi 10 no 28 kuMasipala waseRay Nkonyeni ngenxa yokuvela kwesikhala kule Wadi, futhi nginquma umhla zi-18 kuMfumfu 2017 njengosuku okuyobanjwa ngalo lolu khetho lokuchibiyela.

Sikhishwe ngaphansi kweSandla sami eThekwini ngalolu suku lomhla zi-31 kuNtulikazi, oNyakeni weziNkulungwane eziMbili neShumi nesiKhombisa.

NKK. N DUBE-NCUBE

iLungu loMkhandlu oPhethe esiFundazweni saKwaZulu-Natali elibhekele ezoHulumeni baseKhaya

PROVINCIAL NOTICE 103 OF 2017

DEPARTMENT OF CO-OPERATIVE GOVERNANCE AND TRADITIONAL AFFAIRS

NOTICE IN TERMS OF SECTION 25(4) OF THE LOCAL GOVERNMENT: MUNICIPAL STRUCTURES ACT, 1998: BY-ELECTION IN WARD 2 OF THE RICHMOND MUNICIPALITY

I, Nomusa Dube-Ncube, Member of the KwaZulu-Natal Executive Council responsible for Local Government and Traditional Affairs, and after consultation with the Electoral Commission, hereby give notice under powers vested in me by section 25(4) of the Local Government: Municipal Structures Act, 1998 (Act No. 117 of 1998), that I have called a by-election in Ward 2 of the Richmond Municipality as a result of the vacancy that has occurred in the said Ward, and that I have set 18 October 2017 as the date for the said by-election.

Given under my hand at Durban this 14th day of August Two thousand and Seventeen.

MS N. DUBE-NCUBE, MPL Member of the Executive Council of the Province of KwaZulu-Natal responsible for local government

PROVINSIALE KENNISGEWING 103 VAN 2017

DEPARTEMENT VAN SAMEWERKENDE REGERING EN TRADISIONELE SAKE

KENNISGEWING INGEVOLGE ARTIKEL 25(4) VAN DIE WET OP PLAASLIKE REGERING: MUNISIPALE STRUKTURE, 1998: TUSSENVERKIESING IN WYK 2 VAN DIE RICHMOND MUNISIPALITEIT

Ek, Nomusa Dube-Ncube, Lid van die Uitvoerende Raad van KwaZulu-Natal verantwoordelik vir Plaaslike Regering en Tradisionele Sake, na oorlegpleging met die Verkiesingskommissie, gee hiermee kragtens die bevoegdheid aan my verleen deur artikel 25(4) van die Wet op Plaaslike Regering: Munisipale Strukture, 1998 (Wet No. 117 van 1998), kennis dat ek 'n tussenverkiesing geroep het in Wyk 2 van die Richmond Munisipaliteit na aanleiding van die vakature wat in die vermelde wyk ontstaan het, en dat ek 18 Oktober 2017 as die datum vir die vermelde tussenverkiesing vasgestel het.

Gegee onder my Hand te Durban op hierdie 14de dag van Augustus, Tweeduisend-en-seventien.

MEV N DUBE-NCUBE, LUR

Lid van die Uitvoerende Raad van die Provinsie van KwaZulu-Natal verantwoordelik vir Plaaslike Regering

UMNYANGO WEZOKUBUSA NGOKUBAMBISANA NEZOMDABU

ISAZISO NGOKWESIGABA 25(4) SOMTHETHO WEZINHLAKA ZOMASIPALA WOHULUMENI BASEKHAYA, 1998: UKHETHO LOKUCHIBIYELA KUWADI 2 KUMASIPALA WASERICHMOND

Mina, Nomusa Dube-Ncube, iLungu loMkhandlu oPhethe KwaZulu-Natali elibhekele ezoHulumeni baseKhaya nezoMdabu, ngemuva kokubonisana neKhomishana yoKhetho, ngalokhu ngikhipha isaziso ngokwamandla engiwanikezwe yisigaba 25(4) soMthetho weziNhlaka zoMasipala woHulumeni baseKhaya, 1998 (uMthetho No. 117 ka 1998), sokuthi kuzoba nokhetho lokuchibiyela kuWadi 2 kuMasipala waseRichmond ngenxa yokuvela kwesikhala kule Wadi, futhi nginquma umhla zi-18 kuMfumfu 2017 njengosuku okuyobanjwa ngalo lolu khetho lokuchibiyela.

Sikhishwe ngaphansi kweSandla sami eThekwini ngalolu suku lomhla zi-14 kuNcwaba, oNyakeni weziNkulungwane eziMbili neShumi nesiKhombisa.

NKK. N DUBE-NCUBE

iLungu loMkhandlu oPhethe esiFundazweni saKwaZulu-Natali elibhekele ezoHulumeni baseKhaya

		transport Department: Transport		GAZETTE LGKZNG19-2017- AUG
	SAM	Province of KwaZulu-Natal		REGION: ALL
1) 3)	Applicant: ID NO. 681	n Number: APP0091296 NS SHANGASE 0275342083 n: PINETOWN TAXI OWNERS ASSOC.(HILL	2) 4)	Gazette Number: LGKZNG19-2017-AUG Applicant Address: 50 BERENDENE FLAT 6 UNION LANE PINETOWN 3610
5) Existing Licence Holder: NOT APPLICABLE ID NO. NOT APPLICABLE		6)	Existing Licence Holder Address: NOT APPLICABLE	
7)	Type of ap	plication: NEW OPERATING LICENCE	8)	Operating Licence Number: NOTAVAILABLE
9)	Vehicle Ty	pe: MINIBUS	10)	1 X 15 (SEATED) + 0 (STANDING)
11)	Region: DL	JRBAN WEST		
12.1	PINETO	WN –MPUMALANGA T/SHIP.		
	ROAD - STOP-D TAXI ST PICKING PASSEN WALLEN TAXI ST T/SHIP TAXI ST UP PAS PASSEN NB : RO TAXI AS 1.2 PINN FROM F TURN L PICKING DROPP TO POL DROPP	TURN LEFT AT THE ROBOT INTO OLD MAIN ROPPING –TO GILLITS TAXI STOP DROPPIN OP DROPPING AND PICKING UP PASSENGE OF DROPPING AND PICKING UP PASSENGE COP DROPPING AND PICKING UP PASSENGE TURN LEFT TO UNIT 6(H) TAXI STOP DROPPING OP DROPPING AND PICKING UP PASSENGE SENGERS-UNIT 1 (A), BACK TO MPUMALANC NGERS AND RETURN TO PINETOWN TAXI RA UTE TO BE OPERATED STRICTLY IN ACCOR SOCIATION – LIMITED TO 37 VEHICLES PER ETOWN TAXI RANK TO HAMMARSDALE INDU PINETOWN HILL STREET TAXI RANK, RIGHT H EFT INTO OLD MAIN RD PROCEED AND TUR O POSSENGERS, TO MAYTIME, DROPPIN ING AND PICKING UP PASSENGERS, TO EMI O PONY DROPPING AND PICKING UP PASSENGERS, TO EMI O PONY DROPPING AND PICKING UP PASSENGERS, AND RE	I RD, F IG ANI ERS - INTEI KING I ERS-CI ING A ERS UI GA TA ANK A DANC DAY. JSTRI HILL S DAY. JSTRI BERT(ENGEF ETURI	RCHANGE TURN LEFT INTO P385 PASS UP PASSENGERS-HAMMARSDALE (WEBBER) ROSS THE BRIDGE TOWARDS MPUMALANGA ND PICKING UP PASSENGERS-TO UNIT 3 (C) INIT 4(D) TAXI STOP DROPPING AND PICKING XI RANK DROPPING AND PICKING UP ALONG THE SAME ROUTE. CE WITH AGREEMENT WITH MPUMALANGA IAL AREA. STREET THEN JOINING ANDERSON ROAD GHT INTO M13 PASS KLOOF, DROOPING AND D PICKING UP PASSENGERS, TO GILLITS ON DROPPING AND PICKING UP PASSENGERS,
	DROPPING AND PICKING UP PASSENGERS, TURN LEFT TOWARDS HAMMARSDALE INDUSTRIAL AREA DROPPING AND PICKING UP PASSENGERS, TURN RIGHT TO HAMMARSDALE SHOPPING CENTRE DROPPING AND PICKING UP PASSENGERS, TURN RIGHT TO UMLABA VILLAGE, DROPPING AND PICKING UP PASSENGERS, RETURN BACK TO PINETOWN ALONG THE SAME ROUTE DROPPING AND PICKING UP PASSENGERS AND RETURN ALONG THE SAME ROUTE IN REVERSE. NB : ROUTE TO BE OPERATED STRICTLY IN ACCORDANCE WITH AGREEMENT WITH MPUMALANGA TAXI ASSOCIATION – LIMITED TO 37 VEHICLES PER DAY.			
12.2	4. PINE	TOWN TO SPRINGFIELD PARK.		
	FROM HILL STREET TAXI RANK INTO HILL STREET, INTO ANDERSON ROAD, RIGHT INTO OLD MAIN ROAD (M31) LEFT INTO ST. JOHNS AVENUE (M19), PROCEED ALONG M19 TO THE INTERSECTION WITH N2. TURNS LEFT SERVICE ROAD, RIGHT INANDA ROAD (M21) AND PROCEED TO SPRINGFIELD INDUSTRIAL PARK ALONG PALMFIELD ROAD (PICK UP AND DROP OFF) AND RETURN ALONG THE SAME ROUTE TO PINETOWN IN REVERSE.			
		RANKING IS PERMITTED IN SPRINGFIELD AI DESIGNATED TAXI STOPS.	ND PA	ASSENGERS MAY ONLY BE PICKED UP AND OR

		transport Department: Transport Province of KwaZulu-Natal		GAZETTE LGKZNG19-2017- AUG REGION: ALL
12.3	PINETOW	N TO DURBAN MARKET.		
	ROAD (M: DURBAN LEFT OFF DUTCH R UP PASSI RETURN ALONG M	31) AN PROCEED TO JOIN IN PROCEED LEFT TO BRICK F THE N3 AT TOLLGATE TO D OAD, TURN RIGHT INTO MAF ENGERS. TO N3 AND PROCEED ALON	NTO HILL STREET, INTO ANDERSON RO TO M13 AND PROCEED TO JOIN N3 TO I IELD ROAD TO DROP OFF ONLY AND RE OROP OFF ONLY. RETURN ONTO N3 AND RKET ROAD AND PROCEED TO RANK 12 G BEREA ROAD SOUTH TO JAN SMUTS I 131)AND TURN LEFT INTO ANDERSON S T.	DURBAN. UPON ENTERING TURN INTO N3 AND TURN PROCEED TO OLD 2 TO DROP OFF AND PICK HIGHWAY AND PROCEED
	ALTERNA	TIVE 1.		
	ROAD (M: ROAD NC	31) AND PROCEED ALONG (M	O HILL STREET, INTO ANDERSON ROAD M31 TO M13 BECOMING JAN SMUTS HIG DUTCH ROAD, RIGHT INTO MARKET RO NREVERSE.	HWAY, LEFT INTO BEREA
12.4	PINETOV	VN TO ISIPINGO		
	GRIMSBY M30/SOU ROAD, LE ROAD, RI PARDY R INTO N2 / ROAD, LE FRAME T, DROPPIN	ROAD, PASS CLAIRWOOD F TH COAST ROAD, LEFT INTC FT INTO R102 DROPPING PA GHT INTO OLD MAIN ROAD A OAD. RETURN TRIP: RETURI AND TAKE LEFT TO N3 TAKE FT M31/OLD MAIN ROAD, TU AXI STOP, TURN LEFT TAKE	RANK SAME AS UMLAZI NMR UP TO N2, IOSPITAL TAXI STOP, DROPPING PASSE PRINCE MCWAYIZENI DRIVE, LEFT INTO ASSENGERS, BECOMING JEFFELS ROAL AND RANK AT THE INTERSECTION OF OI N TO M35/OLD MAIN ROAD, TURN RIGHT LEFT INTO M13, TAKE LEFT EDEN ROAL IRN RIGHT INTO ESCOMBE ROAD, DROF SHEPSTONE ROAD, TURN RIGHT INTO O HT INTO OLD MAIN ROAD, LEFT ANDERS T TAXI RANK.	ENGERS-TAKE RIGHT INTO O OLD SOUTH COAST D, LEFT ALONG JEFFELS LD MAIN ROAD AND TINTO R102 AND LEFT D, RIGHT M5/ STAPLETON PPING PASSENGERS AT CROMPTON STREET
12.5	ROAD, RI (M19), TU	GHT INTO OLD MAIN ROAD F	RANK TURN RIGHT INTO HILL STREET, J PICKING UP PASSENGERS, TURN LEFT A M41 OFF-RAMP INTO PHOENIX HIGHWA	AT ST. JOHNS AVENUE
12.6	PINETOW	'N TO WESTWOOD MALL VIA	WESTVILLE NORTH.	
	PROCEEL	D TO COWIES HILL JOIN M13	80 RIGHT INTO ANDERSON ROAD RIGH , PICK UP AND DROP OFF ALONG THE R IVERSITY ROAD / ESSEX TERRANCE INT	OUTE E.G. WESTVILLE
12.7	PINETOW	N TO UNIVERSITY OF KWAZ	ULU NATAL VIA WESTVILLE NORTH.	
	COWIES I STRAIGH CONDITIC	HILL AND JOIN M13, DROP A T TO UNIVERSITY WESTVILL	IT INTO ANDERSON, RIGHT INTO OLD M ND PICK UP PASSENGERS AT WESTVILL E CAMPUS AND RETURN USING THE SA ING UP OF PASSENGERS OUTSIDE WES) ON RETURN TRIP.	E CENTRÉ AND PROCEED

	transport Department: Transport Province of KwaZulu-Natal		L(A	GAZETTE GKZNG19-2017- UG EGION: ALL
1)	Application Number: APP0090578	2)	Gazette Number: LGKZ	NG19-2017-AUG
3)	Applicant: NM MTHEMBU ID NO. 6502110384087 Association: KWANGWANASE TAXI ASSOCIATION	4)	Applicant Address: P O BOX 4204 KWA-NGWANASE	
5)	Existing Licence Holder: NOT APPLICABLE ID NO. NOT APPLICABLE	6)	3973 Existing Licence Holde NOT APPLICABLE	r Address:
7)	Type of application: NEW OPERATING LICENCE	8)	Operating Licence Nun	nber: NOTAVAILABLE
9)	Vehicle Type: MINIBUS	10)	1 X 14 (SEATED) + 0 (S	TANDING)
11)	Region: UMKHANYAKUDE			
12.1	FROM KWANGWANASE WE TAKE R22/5 WEST ROA TO R22, PASS NGUTSHANE, PASS MSELENI, MBAZ HLUHLUWE, STRAIGHT TO WEST ROAD, TURN LEF MBONAMBI, TO MANDENI AND ONLY DROP PASSE MAHARINI, GINGINDLOVU, STANGER ROAD TO DU TAKE ARGUI STREET, WE PASS TRAIN BRIDGE, TU STATION TO THE YMCA TAXI AND RETURN USING	WANA FT TO N NGER IRBAN, JRN LE	, PASS LOWER MKUZE, I N2, SOUTH PASS MFEKA S, PASS STANGER TAXI MHLANGA TO THE ROB FT R102, MNGENI ROAD	MDUKU, PASS YI, MTUBATUBA, PASS RANK, EMPANGENI, OD NEAR CASINO, WE
12.2	FROM KWANGWANASE WE TAKE R22/5 WEST ROA CONTINUE TO R522/5, PASS SKHEMELE AND CRO PASS BHAMBANANA AND TURN LEFT TO R522/1 TO STRAIGHT N2, PASS MKUZE, PASS BABAYALAA HO MBONAMBI, PASS NSELENI STRAIGHT N2 Y-JUNCT THE SECOND ROBOT, TURN LEFT, TAKE RIGHT TO RETURN TO SAME ROUTE.	SS POI O JOZI DTEL, F TION, T	NGOLA RIVER, PASS MA NI PASS NKOKONI, TURI PASS HLUHLUWE, PASS URN RIGHT TO R102, WI	LWALWA BOOM GATE N LEFT TO N2 SOUTH, MTUBA, VIA E GO STRAIGHT TO
12.3	FROM KWANGWANASE TAXI RANK WE TAKE R22/5 TAKE R522/5 WEST, PASS SCABAZINI, PASS SKHE TURN INTO R22/51 PASS JOZINI, NKONKONI, TURN INTO MKUZE TAXI RANK AND RETURN ON THE SA	MELEL I LEFT	E, PASS MAKWAKWA, PA INTO N2 SOUTH, DRIVE	ASS BHAMBANANA,
12.4	FROM KWANGWANASE TAXI RANK WE TAKE R22/5 R522/5 STRAIGHT TO SCABAZINI, PASS SKHEMELI STRAIGHT INGWAVUMA ROPAD, PASS NTABEYEN THE SAME ROUTE	ELE PA	SS MAKWAKWA, BHAME	ANANA AND PROCEED
12.5	FROM KWANGWANASE TAXI RANK WE TAKE R22/5 NONDWAYIZA, PASS PHELINDABA CYCLE, PROCE MTIKINI AND SKHEMELELE AND RETURN TO THE S	ED ST	RAIGHT TO R522/5, PASS	
12.6	FROM KWANGWANASE TAXI RANK WE TAKE R22/5 STRAIGHT TO R522/5, PASS SCABAZINI, SHANGW/ NDABA CLINIC, OPHONDWENI MARKET, DIRECT A	ANA, M	TIKINI, ŠKHEMELELE, TU	JRN TO D1894, PASS
12.7	FROM KWANGWANASE TAXI RANK WE TAKE R22/5 LEFT TO R22/0, PASS NSALAMANGA HIGH SCHOO MLAMULA, MSELENI HOSPITAL, MBAZWANA TAXI I	L VIA G	ENERAL OR EGAGASIN	, NGUTSHANA PASS
12.8	FROM KWANGWANASE TAXI RANK WE TAKE R22/5 NONDWAYIZA, PASS PHELINDABA CYCLE, TURN L NSALAMANGA HIGH SCHOOL, PASS EGAGASINI, N PASS MAKATSINI, MAPHOYISENI, EMTHUZINI, PAS MANZENGWENYA PRIMARY SCHOOL AND DIRECT	EFT TO IGUTSI IS HLAI) R22/0, PASS KOFI PRIN HANA, LEFT TO D1849 ST HLAMBA STRAIGHT TO C	IARY, VILANCE IRAIGHT TO D1849, CHITHIMUZI AND
12.9	FROM KWANGWANASE TAXI RANK WE TAKE R22/5 SHAYIANA HIGH SCHOOL, PASS ZAMALEKA TO MA ROYAL AND RETURN TO THE SAME ROUTE		,	,
12.1	0 FROM KWANGWANASE TAXI RANK WE TAKE R22/5 THE SEA HIGH SCHOOL NEAR BORDER RIGHT TO TO KWAPHUZA BORDER, PASS NAZARETH CHURC KWAPHUZA MINI BORDER POST DIRECT AND RET	SOKA CH TEM	LEZANGOMA, TURN LEF IPLE AND MTHWETHWA	T ROAD NO NUMBER





LGKZNG19-2017-AUG REGION: ALL

12.11 FROM KWANGWANASE WE TAKE R22/5 WEST ROAD PASS PHELINDABA CYCLE, PROCEED STRAIGHT TO R522/5 PASS SKHEMELELE TO MAKWAKWA BOOM GATE STRAIGHT TO BHAMBANANA TO JOZINI DAM, PROCEED STRAIGHT TO NKONKONI AND RIGHT TO N2, NORTH PASS PHONGOLA PASS TSHEJUBA HOSPITAL, PASS ERMELO WE PROCEED TO R17 BETHAL PASS TRICHARD VIA KING ROSE LESLEY, PASS SPRINGS, PASS BENONI VIA GERMISTON WE TAKE COMMERCIAL STREET STRAIGHT, TURN TO WALMARUS STREET, TURN TO WANDERES STREET TO THE PARK CITY TAXI RANK NO.1 AND RETURN USING THE SAME ROUTE.

	transport Department: Transport Province of KwaZulu-Natal		GAZETTE LGKZNG19-2017- AUG REGION: ALL			
1)	Application Number: APP0091317	2)	Gazette Number: LGKZNG19-2017-AUG			
3)	Applicant: TM NZIMANDE ID NO. 7302195403087 Association: DASSENHOEK TAXI ASSOCIATION	4)	Applicant Address: 23 MCIVER ROAD ASHLEY,PINETOWN KWA ZULU NATAL			
5)	Existing Licence Holder: NOT APPLICABLE ID NO. NOT APPLICABLE	6)	3610 Existing Licence Holder Address: NOT APPLICABLE			
7)	Type of application: NEW OPERATING LICENCE	8)	Operating Licence Number: NOTAVAILABLE			
9)	Vehicle Type: MINIBUS	10)	1 X 15 (SEATED) + 0 (STANDING)			
11)	Region: DURBAN WEST					
	FROM DASSENHOEK TAXI RANK TURN LEFT INTO MILKY WAY, PROCEED AND TURN LEFT INTO OLD RICHMOND ROAD M1 WHICH BECOMES RICHMOND ROAD THEN TURN LEFT INTO GLENUEGIE ROAD, TURN RIGHT INTO LAUTH AND THEN LEFT INTO CROMPTON STREET, TURN LEFT INTO SHEPSTONE ROAD, RIGHT INTO ESCOMBE ROAD AND LEFT INTO CHELSEA AVENUE AND LEFT INTO NEW GERMANY SHOPPING CENTRE. RETURN: FROM NEW GERMANY DROP OFF/PICK UP POINT TURN RIGHT INTO CHELASEA AVENUE AND THEN RIGHT INTO ESCOMBE ROAD, LEFT INTO SHEPSTONE ROAD AND RIGHT INTO CROMPTON PROCEED AND TURN RIGHT INTO OLD MAIN ROAD THEN LEFT INTO ANDERSON STREET TAXI RANK IN PINETOWN, TURN LEFT INTO OLD MAIN ROAD WHICH BECOME RICHMOND ROAD M1 THEN THE REST IS THE SAME AS FORWARD ROUTE.					
12.2	.2 FROM DASSENHOEK TAXI RANK INTO MILKY WAY, PROCEED STRAIGHT AND TURN LEFT INTO OLD RICHMOND ROAD M1 WHICH BECOMES RICHMOND ROAD, TURN RIGHT ONTO THE N3 FREE WAY RAMP TOWARDS DURBAN, PROCEED ALONG OLD DUTCH ROAD WHICH BECOMES ALICE STREET THEN RIGHT INTO MARKET ROAD AND RIGHT AGAIN INTO SERVICE ROAD THEN PROCEED TO UNIVERSITY AVENUE RANK NO.98 FROM RANK NO.98 UNIVERSITY AVENUE TURN RIGHT INTO LANCERS ROAD AND RIGHT INTO ALIWAL ROAD THEN INTO CANON GATE ROAD AND PROCEED ONTO THE N3 FREE WAY RAMP, PROCEED ALONG N3 FREE WAY AND TURN LEFT INTO RICHMOND ROAD M1 WHICH BECOMES OLD RICHMOND ROAD, TURN RIGHT ONTO MILKY WAY THEN THE REST IS THE SAME AS FORWARD ROUTE.					
12.3	DASSENHOEK TO WESTMEAD VIA MARIANRIDGE,	KTT, N	PA AND SURPRISE FARM.			
	FROM: DASSENHOEK TAXI RANK PROCEED ALONG MULKY AND TURN LEFT INTO M1 WHICH BECOMES RICHMOND ROAD, TURN LEFT INTO SWANFIELD ROAD, LEFT INTO AUBREY ROAD THEN LEFT INTO GILITS ROAD AND LEFT INTO WESTMEAD TAXI STOP. RETURN. FROM: WESTMEAD TAXI STOP TURN RIGHT INTO SWANFIELD ROAD, RIGHT INTO RICHMOND ROAD, WHICH BECOMES M1, TURN RIGHT INTO MILKY WAY AND PROCEED TO DASSENHOEK.					
12.4	FROM DASSENHOEK TO POINT WITHIN PROVINC OF PASSENGERS EN ROUTE.	FROM DASSENHOEK TO POINT WITHIN PROVINCE OF KZN ONLY.NO PICKING UP OR SETTING DOWN OF PASSENGERS EN ROUTE.				

		transport Department: Transport Province of KwaZulu-Natal		GAZETTE LGKZNG19-2017- AUG REGION: ALL		
1)	Application	Number: APP0091510	2)	Gazette Number: LGKZNG19-2017-AUG		
3)	Applicant: IZ ID NO. 54070 Association: ASSOCIATIO	025339088 RICHMOND TAXI OWNERS	4)	Applicant Address: P O BOX 832 RICHMOND KWAZULU NATAL 3780		
5)	Existing Lice ID NO. NOT	ence Holder: NOT APPLICABLE APPLICABLE	6)	Existing Licence Holder Address: NOT APPLICABLE		
7)	Type of appl	ication: NEW OPERATING LICENCE	8)	Operating Licence Number: NOTAVAILABLE		
9)	Vehicle Type	: MINIBUS	10)	1 X 15 (SEATED) + 0 (STANDING)		
11)	Region: UMC	GUNGUNDLOVU				
12.	INBOUND		1231, D12	229, SHEPSTONE STREET TO RICHMOND RANK		
	NO.1 SHEPSTONE STREET (KPX0024). OUTBOUND: FROM RICHMOND RANK NO.1 SHEPSTONE STREET (KPX0024) ROUTE PASSING: SHEPSTONE STREET, D1229, D1231 TO MAGODA.					

			transport Department: Transport Province of KwaZulu-Natal			GAZETTE LGKZNG19-2017- AUG REGION: ALL
1)	Ap	plication I	Number: APP0090812	2)	Gazette Number: LG	KZNG19-2017-AUG
3)	Ap ID As	plicant: M NO. 73051	JWARA JP 55382084 RICHMOND TAXI OWNERS	4)	Applicant Address: PO BOX457 RICHMOND 3780	
5)			6)	Existing Licence Hol NOT APPLICABLE	lder Address:	
7)	Ту	pe of appl	ication: NEW OPERATING LICENCE	8)	Operating Licence N	umber: NOTAVAILABLE
9)	Ve	hicle Type	: MINIBUS	10)	1 X 0 (SEATED) + 0 (STANDING)
11)	Re	gion: UMC	GUNGUNDLOVU			
	12.1 FROM: RICHMOND RANK NO.2 NELSON STREET(KPX0023), CHILLEY STREET, DURBAN ROAD, MR5 REGGIE HADEBE(RICHMOND)ROAD, ALEXANDRA ROAD, COLLEGE ROAD, WEST STREET, LANGALIBALELE (LONGMARKET) STREET, CHURCH STREET, BOSHOFF STREET TO PROFESSOR NYEMBEZI (SYMMONS) CENTRE TAX TERMIANL (KPC0093) .FROM:PROFESSOR NYEMBEZI (SYMMONS)CENTRE TAXI TERMINAL(KPC0093),PIETERMARITZ, CH ALBERT LUTHULI (COMMERCIAL) STREET, ALEXANDRA ROAD, REGGIE HADEBE (RICHMOND) ROA MR5, DURBAN ROAD, CHILLEY STREET, NELSON STREET TO RICHMOND RANK NO.2 ? NELSON (KPX0023).				ST STREET, ET TO PROFESSOR),PIETERMARITZ, CHIEF BE (RICHMOND) ROAD,	
12.2		MASANG	AZANE TO RICHMOND.			
		TO RICHN	2: FROM MASANGAZANE – P121/D388 (KPX) MOND RANK NO.1-OFF SHEPSTONE STREE	ET (KF	2X0023).	
			ND: FROM RICHMOND RANK NO.1-OFF SHE DNE, P121 TO MASANGAZANE – P121/D388			3) ROUTE PASSING
12.3		CHILLEY OUTBOUI	FROM RICHMOND RAK NO.2 - NELSON S STREET, SHEPSTONE STREET, MR5, P24,F ND:FROM ESTON RANK, OFF P489 (KPX00 CHILLEY STREET, NELSON STREET TO RIG	21 TO 22)RC	D ESTON RANK OFF F DUTE - PASSING: P21,	P489 (KPX0022). P24, MR5, SHEPSTONE
12.4	•		ND TO DURBAN INBOUND: FROM RICHMON),CHILLEY STREET, DURBAN ROAD, MR5, I			IREET
			TIVE ROUTE: NELSON STREET, CHILLEY S AD, CROMPTON ROAD, M13, N3.	TREE	T, SHEPTSONE STRE	ET, MR5, P338, M13,OLD
		DURBAN NELSON	TO RICHMOND OUTBOUND: FROM DURBA STREET.	N, N3	, P338 ,MR5 ,DURBAN	ROAD, CHILLEY STREET,
			TIONS: ONLY DROPPING-OFF OF PASSEN GERS IS NOT PERMITTED.	GERS	IS PERMITTED IN PIN	ETOWN, PICKING-UP OF
12.5		GENGESI	HE TO RICHMOND.			
		INBOUND				
			ENGESHE ROUTE - PASSING: D684, P121, I PSTONE STREET (KPX0024).	VR5, \$	SHEPSTONE STREET	TO RICHMOND RANK
		OUTBOUI	ND			
			CHMOND RANK NO.1 SHEPSTONE STREE MR5, P121, D684 TO GENGESHE.	Г (КРУ	(0024) ROUTE - PASS	ING: SHEPSTONE

	transport Department: Transport Province of KwaZulu-Natal	GAZETTE LGKZNG19-2017- AUG REGION: ALL
12.6	MAGODA TO RICHMOND.	
	INBOUND: FROM MAGODA ROUTE - PASSING: D1231, D1229, SHEPSTONE S NO.1 SHEPSTONE STREET (KPX0024).	TREET TO RICHMOND RANK
	OUTBOUND: FROM RICHMOND RANK NO.1 SHEPSTONE STREET (KPX0024) SHEPSTONE STREET, D1229, D1231 TO MAGODA.	ROUTE PASSING:
12.7	NDALENI TO RICHMOND	
	INBOUND FROM: NDALENI ROUTE - PASSING: D1229, SHEPSTONE STREET SHEPSTONE STREET (KPX0024).	TO RICHMOND RANK NO. 1-
	OUTBOUND	
	FROM: RICHMOND RANK NO. 1-SHEPSTONE STREET (KPX0024) ROUTE - PA STREET, D1229 TO NDALENI.	ASSING: SHEPSTONE
12.8	PHATHENI TO RICHMOND	
	INBOUND FROM PHATHENI TO RICHMOND RANK NO.2-NELSON STREET (KE SHEPSTONE STREET, CHILLEY STREET, NELSON STREET.	PX0023), D59, MR5,
	OUTBOUND FROM RICHMOND RANK NO. 2-NELSON STREET (KPX0023),NEL STREET, SHEPSTONE STREET, MR5,D59 TO PHATHENI.	LSON STREET, CHILLEY
12.9	SIMOZOMENI TO RICHMOND.	
	INBOUND: FROM SIMOZOMENI ROUTE - PASSING D1230, D1229, SHEPSTON RANK NO.1-SHEPSTONE STREET (KPX0024).	E STREET TO RICHMOND
	OUTBOUND: FROM RICHMOND RANK NO.1-SHEPSTONE STREET (KPX0024) SHEPSTONE STREET, D1229, D1231, D1230 TO SIMOZOMENI.	ROUTE - PASSING:
12.10	FROM: NHLAZUKA, D274,MR5, SHEPSTONE STREET, CHILLEY STREET, NEL RANK NO.2-NELSON STREET (KPX0023) FROM: RICHMOND RANK NO.2-NELSON STREET (KPX0023), CHILLEY STREE	
12.11	MR5, D274 TO NHLAZUKA. RICHMOND TO IXOPO.	
12.11	FROM RICHMOND RANK NO2-NELSON (KPX0023) ROUTEVIA NELSON, CHIL IXOPO.	LEY, SHEPSTONE, MR5 TO
	OUTBOUND:FROM IXOPO ROUTE VIA MR5, SHEPSTONE, CHILLEY, NELSO NO.NELSON (KPX0023).	N TO RICHMOND RANK

			transport Department: Transport Province of KwaZulu-Natal			GAZETTE LGKZNG19-2017- AUG REGION: ALL
1) A	pplication N	Number: APP0090814	2)	Gazette Number: LGP	KZNG19-2017-AUG
3	IC A	pplicant: BI DNO: 51032 ssociation: SSOCIATIO	15612083 KWAMAKHUTHA UTD TAXI OWNERS	4)	Applicant Address: PO BOX23536 ISIPINGO KWA-ZULU NATAL 4110	
5		Existing Licence Holder: NOT APPLICABLE ID NO. NOT APPLICABLE			Existing Licence Hole NOT APPLICABLE	der Address:
7) T	ype of appli	cation: NEW OPERATING LICENCE	8)	Operating Licence N	umber: NOTAVAILABLE
9) V	ehicle Type	: MINIBUS	10)	1 X 15 (SEATED) + 0	(STANDING)
1	1) R	egion: NINC	GIZMU 1			
1	2.1	RIGHT TC SIFISO SU KWAMAKI TURN RIG SCHOOL, LEFT INTO	VAMAKHUTHA TAXI RANK MTHAMBO ROA D SECTION 9,10,11 TURN LEFT TO KWAMAI JPERMARKET TO KWAMAKHUTHA COMPI HUTHA SPORTS GROUND PROCEED TO S GHT USING SOMPUKANE ROAD TO TIOXID ZUZUMQHUELE HIGH SCHOOL, PASSING D OLD MAIN ROAD, LEFT INTO PARDY ROA PINGO, AND RETURN ALONG THE SAME F	KHUTH REHEN ECTIC E, EZII EKUH AD AN	HA COMPREHENSIVE I NSIVE HIGH SCHOOL F DN 19,20,21,22,23 PASS MBOKODWENI PASSIN ILENGI HOSPITAL, ORI D PROCEED TO THE T	HIGH SCHOOL PASSING PASSING SING GOSPEL CHURCH IG KUSAKUSA PRIMARY ENT PRIMARY SCHOOL
	2.2	SUPERMA TIOXIDE,	ADE ROAD EZIMANGWENI TURN RIGHT TO ARKET THEN TURN RIGHT M35, PASSING H EKHLENGENI HOSPITAL, ORIENT PRIMAR OAD TAXI RANK DIRECT AND RETURN.	<wam< td=""><td>AKHUTHA CEMETERY</td><td>, KWAMBONWA,</td></wam<>	AKHUTHA CEMETERY	, KWAMBONWA,
1	2.3	(M35), TU LEFT TO I	/AMAKHUTHA TAXI RANK, MTHAMBO ROA RN TO AMANZIMTOTI ROAD TURN LEFT TO LAVENDER GATE DRIVE TO INDUSTRIAL P UTE IN REVERSE.	O M37	PROCEED TO MOSS I	KOLNICK ROAD TURN
1	2.4	FROM KW	AMAKHUTHA TO DURBAN VIA ABOURTOV	VN.		
		COLLEGE RIGHT, P/ LEFT TO S THE BRID PASS KIN THE TAXI RIGHT IN INTO JAC INTO WAR STREET, RANK IN 1	REGISTERED TAXI RANK IN KWAMAKHUTH ON THE LEFT, PASS KWAMAKHUTHA CLI ASS KWAMAKHUTHA SERVICE STATION O JOIN M37 PASS SOUTHGATE INDUSTRIAL GE PASS MOSSKOLNIK ON RAMP, TURN L GSWAY HOSPITAL) TURN LEFT IN TO OPF RANK IN ABOURTOWN. FROM ABOURTOW TO DICKENS ROAD, TURN LEFT INTO M4 F OBS OFF RAMP (DROP ONLY) BACK TO FF RWICK AVENUE, RIGHT INTO ALICE STREE RIGHT INTO RUSSEL STREET, LEFT INTO NO: 108 AND RETURN USING THE SAME A	NICON N THE AREA LEFT T PENHE WN MA REEW REEW REEW ALEX PPRO	N THE RIGHT, PASS K ELEFT, TURN RIGHT IN PROCEED TO CROSS O JOIN KINGSWAY RO IMER ROAD AND PRO ALL TURN LEFT INTO A VAYNORTH BOUND, PF AY, TURN LEFT INTO N GHT INTO GREY STRE ANDRA STREET, AND F VED ROUTE.	VASHABALALA ON THE NTO MASON ROADTURN S THE FREEWAY OVER DAD, (PROCEED TO CEED STRAIGHT INTO BOUR ROAD, TURN ROCEED AND TURN LEFT MOORE ROAD, RIGHT ET, RIGHT INTO SMITH
1	2.5	FROM KV	VAMAKHUTHA TO ISIPINGO VIA ARBOURT	OWN.		
		ON THE L SOMPUKA THE FULL PASSING KYNOCHI INTO OPF AND PRO ROAD TO (GRANTS TO PROS LEFT, TUI RANK NO	APPROVED TAXI RANK IN KWAMAKHUTH EFT PASS KWAMAKHUTHA CLINIC ON THE ANE ROAD, PASS KWAMAKHUTHA SERVIC . GOSPEL CHURCH (KWAMAKHUTHA SERVIC ZUZUMQHELE HIGH SCHOOL ON THE LEF ROAD, PASS SIYADUMA DEPOT ON THE R PENHEIMER, PASS EZIMBOKODWENI RAIL CEED TO TAXI RANK IN ARBOUR TOWN. F JOIN OPPENHEIMER ROAD, PASS CHICKE), ON THE LEFT, CROSS OVER THE FREEV PECTOON ROAD, PASS DEPT OF HOME AI RN INTO ISIPINGO OLD MAIN ROAD, TURN :610. AND RETURN USING THE SAME ROU CTON ROAD AND PARDY ROAD ON THE R	E RIGH E STA ETER` T JOII IGHT, WAY S FROM EN LIC VAY, T FFAIR RIGH ITE. N	HT, PASS KWASHABAL ATION ON THE RIGHT, Y ON THE RIGHT), PRO N M37, TURN RIGHT IN TURN LEFT INTO DICK STATION, TURN RIGHT ARBOUR TOWN TAXI CKEN ON THE RIGHT, F TURN LEFT INTO KING S ON THE LEFT, PASS T TO PARDY ROAD IN O PICKING UP OF PAS	ALA, TURN LEFT INTO TURN RIGHT NEXT TO OCEED STRAIGHT TILL ITO PARKS BRIDGE INTO KEN ROAD, TURN RIGHT INTO ARBOUR ROAD, RANK CROSS ARBOUR PASS SHELL GARAGE S WAY ROAD, PROCEED TRADE CENTRE ON THE TO KWAMAKHUTHA TAXI SENGERS BETWEEN

	De Tr	ransport epartment: ansport ovince of KwaZulu-Nata	ıl	GAZETTE LGKZNG19-2017- AUG REGION: ALL
12.6	ARBOURTO	WN TO KWA MAKHUTH	Α.	
	PROCEED S ^T RIGHT INTO	TRAIGHT, PASS WOODI M37 KWAMAKHUTHA, T	TOWN TURN RIGHT INTO M37, PASSING HOUSE USING M37 PROCEED STRAIGH URN LEFT TO MAIN ROAD AND PROCE THE SAME APPROVED ROUTE.	T AND TURN TO P14, THEN
12.7	KWAMAKHU	ITHA TO ATHLONE PAR	K VIA ARBOURTOWN.	
	PROCEED S RIGHT HAND ROAD, PASS WARNER RC TURN LEFT I TURN RIGHT KWAMAKHU	TRAIGHT PASS WOODH SIDE, TURN LEFT TO (KINGSWAY HOSPITAL (DAD, TO ATHLONE PARH NTO LINXOUT ROAD, T INTO ABOUR ROAD AN THA USING THE SAME F	N KWAMAKHUTHA TURN LEFT INTO M14 HOUSE GARAGE, PASS THE SOUTH GAT CROSS OVER THE FREEWAY AND TURN ON THE LEFT. TURN LEFT INTO KING RO CENTRE IN RANK 66.FROM ATHLONE URN RIGHT INTO DICKING ROAD, CROS ND PROCEED TO TAXI RANK IN ARBOUT ROUTEAPPROVEDCONDITIONS:THE AP TO THE NUMBER OF BAYS ALLOCATED	TÉ INDUSTRIAL AREA ON THE I LEFT INTO KINGSWAY DAD TURN LEFT INTO PARK CENTRE RANK 66, IS OVER THE FREEWAY, TOWN, TURN TO PLICANTS ARE ALLOWED TO

			transport Department: Transport Province of KwaZulu-Natal			GAZETTE LGKZNG19-2017- AUG REGION: ALL
1)	Appli	ication N	lumber: APP0090819	2)	Gazette Number: LG	KZNG19-2017-AUG
3)	ID NO Asso). 51032	M NZUZA 15612083 KWAMAKHUTHA UTD TAXI OWNERS N	4)	Applicant Address: PO BOX23536 ISIPINGO KWA-ZULU NATAL 4110	
5)	Existing Licence Holder: NOT APPLICABLE ID NO. NOT APPLICABLE		6)	Existing Licence Hol NOT APPLICABLE	der Address:	
7)	Туре	of appli	cation: NEW OPERATING LICENCE	8)	Operating Licence N	umber: NOTAVAILABLE
9)	Vehio	cle Type	: MINIBUS	10)	1 X 15 (SEATED) + 0	(STANDING)
11)	Regi	on: NING	GIZMU 1			
12.1	RI SI KV TU SU LE	ight to Fiso Sl Wamaki Jrn Rig Chool, Eft Into	VAMAKHUTHA TAXI RANK MTHAMBO R SECTION 9,10,11 TURN LEFT TO KWAM JPERMARKET TO KWAMAKHUTHA COM HUTHA SPORTS GROUND PROCEED TO SHT USING SOMPUKANE ROAD TO TIOX ZUZUMQHUELE HIGH SCHOOL, PASSIN O OLD MAIN ROAD, LEFT INTO PARDY F PINGO, AND RETURN ALONG THE SAM	AKHUTH APREHEN SECTIC (IDE, EZII NG EKUH ROAD AN	IA COMPREHENSIVE NSIVE HIGH SCHOOL I N 19,20,21,22,23 PAS MBOKODWENI PASSII LENGI HOSPITAL, OR D PROCEED TO THE	HIGH SCHOOL PASSING PASSING SING GOSPEL CHURCH NG KUSAKUSA PRIMARY IENT PRIMARY SCHOOL
12.2	2 FROM WADE ROAD EZIMANGWENI TURN RIGHT TO ADAMS ROAD STRAIGHT TO WOODHOUSE SUPERMARKET THEN TURN RIGHT M35, PASSING KWAMAKHUTHA CEMETERY, KWAMBONWA, TIOXIDE, EKHLENGENI HOSPITAL, ORIENT PRIMARY SCHOOL IN LOTUS PARK STRAIGHT TO ISIPINGO PARDY ROAD TAXI RANK DIRECT AND RETURN.			Y, KWAMBONWA,		
12.3	(N Le	135), TUI EFT TO L	/AMAKHUTHA TAXI RANK, MTHAMBO R(RN TO AMANZIMTOTI ROAD TURN LEFT .AVENDER GATE DRIVE TO INDUSTRIA UTE IN REVERSE.	TO M37	PROCEED TO MOSS	KOLNICK ROAD TURN
12.4	- FF	ROM KW	AMAKHUTHA TO DURBAN VIA ABOURT	OWN.		
	C R L F F R R I N S	OLLEGE IGHT, PA EFT TO HE BRID ASS KIN HE TAXI IGHT IN ITO JAC ITO WAF TREET, I	REGISTERED TAXI RANK IN KWAMAKHU ON THE LEFT, PASS KWAMAKHUTHA (ASS KWAMAKHUTHA SERVICE STATION JOIN M37 PASS SOUTHGATE INDUSTRI/ GE PASS MOSSKOLNIK ON RAMP, TUR GSWAY HOSPITAL) TURN LEFT IN TO O RANK IN ABOURTOWN. FROM ABOURT FO DICKENS ROAD, TURN LEFT INTO M OBS OFF RAMP (DROP ONLY) BACK TO RWICK AVENUE, RIGHT INTO ALICE STR RIGHT INTO RUSSEL STREET, LEFT INT NO: 108 AND RETURN USING THE SAME	CLINICON N ON THE AL AREA N LEFT T PPENHE OWN MA 4 FREEW REET, RIC O ALEXA	I THE RIGHT, PASS K LEFT, TURN RIGHT II PROCEED TO CROS O JOIN KINGSWAY R IMER ROAD AND PRO LL TURN LEFT INTO A AY, TURN LEFT INTO I AY, TURN LEFT INTO I GHT INTO GREY STRE NDRA STREET, AND	WASHABALALA ON THE NTO MASON ROADTURN S THE FREEWAY OVER OAD, (PROCEED TO OCEED STRAIGHT INTO ABOUR ROAD, TURN ROCEED AND TURN LEFT MOORE ROAD, RIGHT IET, RIGHT INTO SMITH
12.5	F	ROM KV	VAMAKHUTHA TO ISIPINGO VIA ARBOU	RTOWN.		
	OSC TH P/K IN AI R (OT LE R	N THE L OMPUKA HE FULL ASSING YNOCHF ITO OPP ND PRO OAD TO GRANTS O PROSI EFT, TUF ANK NO	APPROVED TAXI RANK IN KWAMAKHU EFT PASS KWAMAKHUTHA CLINIC ON T ANE ROAD, PASS KWAMAKHUTHA SERV GOSPEL CHURCH (KWAMAKHUTHA CE ZUZUMQHELE HIGH SCHOOL ON THE L ROAD, PASS SIYADUMA DEPOT ON THE ENHEIMER, PASS EZIMBOKODWENI RA CEED TO TAXI RANK IN ARBOUR TOWN JOIN OPPENHEIMER ROAD, PASS CHIC), ON THE LEFT, CROSS OVER THE FRE PECTOON ROAD, PASS DEPT OF HOME RN INTO ISIPINGO OLD MAIN ROAD, TUI 610. AND RETURN USING THE SAME RO CTON ROAD AND PARDY ROAD ON THE	THE RIGH VICE STA EMETER EFT JOII RIGHT, AILWAY S I. FROM CKEN LIC EWAY, T E AFFAIR RN RIGH OUTE. N	IT, PASS KWASHABAL TION ON THE RIGHT, ON THE RIGHT), PRO M37, TURN RIGHT IN TURN LEFT INTO DICH TATION, TURN RIGHT ARBOUR TOWN TAXI KEN ON THE RIGHT, I URN LEFT INTO KING S ON THE LEFT, PASS T TO PARDY ROAD IN O PICKING UP OF PAS	ALA, TURN LEFT INTO TURN RIGHT NEXT TO DCEED STRAIGHT TILL NTO PARKS BRIDGE INTO (EN ROAD, TURN RIGHT INTO ARBOUR ROAD, RANK CROSS ARBOUR PASS SHELL GARAGE S WAY ROAD, PROCEED TRADE CENTRE ON THE TO KWAMAKHUTHA TAXI SSENGERS BETWEEN

	transport Department: Transport Province of KwaZulu-Natal	GAZETTE LGKZNG19-2017- AUG REGION: ALL
12.6	ARBOURTOWN TO KWA MAKHUTHA.	
	FROM APPROVED TAXI IN ARBOURTOWN TURN RIGHT INTO M PROCEED STRAIGHT, PASS WOODHOUSE USING M37 PROCEE RIGHT INTO M37 KWAMAKHUTHA, TURN LEFT TO MAIN ROAD A RANK DIRECT AND RETURN USING THE SAME APPROVED ROU	D STRAIGHT AND TURN TO P14, THEN ND PROCEED TO KWA MAKHUTHA TAXI
12.7	KWAMAKHUTHA TO ATHLONE PARK VIA ARBOURTOWN.	
	FROM A REGISTERED TAXI RANK IN KWAMAKHUTHA TURN LEF PROCEED STRAIGHT PASS WOODHOUSE GARAGE, PASS THE S RIGHT HAND SIDE, TURN LEFT TO CROSS OVER THE FREEWAY ROAD, PASSKINGSWAY HOSPITAL ON THE LEFT. TURN LEFT IN WARNER ROAD, TO ATHLONE PARK CENTRE IN RANK 66.FROM TURN LEFT INTO LINXOUT ROAD, TURN RIGHT INTO DICKING R TURN RIGHT INTO ABOUR ROAD AND PROCEED TO TAXI RANK KWAMAKHUTHA USING THE SAME ROUTEAPPROVEDCONDITIO RANK/PARK VEHICLES ACCORDING TO THE NUMBER OF BAYS	SOUTH GATE INDUSTRIAL AREA ON THE AND TURN LEFT INTO KINGSWAY TO KING ROAD TURN LEFT INTO ATHLONE PARK CENTRE RANK 66, OAD, CROSS OVER THE FREEWAY, IN ARBOUTOWN, TURN TO INS:THE APPLICANTS ARE ALLOWED TO

			transport Department: Transport Province of KwaZulu-Natal		GAZETTE LGKZNG19-2017- AUG REGION: ALL
1) Aj	pplication N	Number: APP0090828	2)	Gazette Number: LGKZNG19-2017-AUG
3	ID As	pplicant: BI NO. 51032 ssociation: SSOCIATIO	15612083 KWAMAKHUTHA UTD TAXI OWNERS	4)	Applicant Address: PO BOX23536 ISIPINGO KWA-ZULU NATAL 4110
5	5) Existing Licence Holder: NOT APPLICABLE ID NO. NOT APPLICABLE		6)	Existing Licence Holder Address: NOT APPLICABLE	
7) Ту	ype of appli	ication: NEW OPERATING LICENCE	8)	Operating Licence Number: NOTAVAILABLE
9) Ve	ehicle Type	: MINIBUS	10)	1 X 15 (SEATED) + 0 (STANDING)
1	1) Re	egion: NING	GIZMU 1		
1	2.1	RIGHT TC SIFISO SU KWAMAK TURN RIG SCHOOL, LEFT INTO) SECTION 9,10,11 TURN LEFT TO KWAMAH JPERMARKET TO KWAMAKHUTHA COMPF HUTHA SPORTS GROUND PROCEED TO S GHT USING SOMPUKANE ROAD TO TIOXIDI ZUZUMQHUELE HIGH SCHOOL, PASSING	KHUTH REHEN ECTIC E, EZII EKUH AD AN	DN 19,20,21,22,23 PASSING GOSPEL CHURCH MBOKODWENI PASSING KUSAKUSA PRIMARY ILENGI HOSPITAL, ORIENT PRIMARY SCHOOL ID PROCEED TO THE TAXI RANK IN PARDY
1	2.2	SUPERM/ TIOXIDE,	ADE ROAD EZIMANGWENI TURN RIGHT TO ARKET THEN TURN RIGHT M35, PASSING H EKHLENGENI HOSPITAL, ORIENT PRIMAR' OAD TAXI RANK DIRECT AND RETURN.	<wan< td=""><td></td></wan<>	
1	2.3	(M35), TU LEFT TO		O M37	KWASHABALALA USING OLD MAIN ROAD PROCEED TO MOSS KOLNICK ROAD TURN AUNDE FACTORY AND RETURN ALONG THE
1	2.4	FROM KW	AMAKHUTHA TO DURBAN VIA ABOURTOV	VN.	
		COLLEGE RIGHT, PA LEFT TO A THE BRID PASS KIN THE TAXI RIGHT IN INTO JAC INTO WAR STREET, RANK IN I	ASS KWAMAKHUTHA SERVICE STATION O JOIN M37 PASS SOUTHGATE INDUSTRIAL IGE PASS MOSSKOLNIK ON RAMP, TURN L GSWAY HOSPITAL) TURN LEFT IN TO OPP RANK IN ABOURTOWN. FROM ABOURTOV TO DICKENS ROAD, TURN LEFT INTO M4 F OBS OFF RAMP (DROP ONLY) BACK TO FF RWICK AVENUE, RIGHT INTO ALICE STREE RIGHT INTO RUSSEL STREET, LEFT INTO J NO: 108 AND RETURN USING THE SAME AI	NICON N THE AREA LEFT T PENHE VN MA REEW REEW REEW ALEX PPRO	N THE RIGHT, PASS KWASHABALALA ON THE E LEFT, TURN RIGHT INTO MASON ROADTURN A, PROCEED TO CROSS THE FREEWAY OVER TO JOIN KINGSWAY ROAD, (PROCEED TO EIMER ROAD AND PROCEED STRAIGHT INTO ALL TURN LEFT INTO ABOUR ROAD, TURN VAYNORTH BOUND, PROCEED AND TURN LEFT AY, TURN LEFT INTO MOORE ROAD, RIGHT GHT INTO GREY STREET, RIGHT INTO SMITH ANDRA STREET, AND PROCEED TO THE TAXI VED ROUTE.
1	2.5	FROM KV	VAMAKHUTHA TO ISIPINGO VIA ARBOURT	OWN.	
		ON THE L SOMPUK/ THE FULL PASSING KYNOCHI INTO OPF AND PRO ROAD TO (GRANTS TO PROS LEFT, TUI RANK NO	EFT PASS KWAMAKHUTHA CLINIC ON THE ANE ROAD, PASS KWAMAKHUTHA SERVIC . GOSPEL CHURCH (KWAMAKHUTHA CEMI ZUZUMQHELE HIGH SCHOOL ON THE LEF ROAD, PASS SIYADUMA DEPOT ON THE RI PENHEIMER, PASS EZIMBOKODWENI RAIL CEED TO TAXI RANK IN ARBOUR TOWN. F JOIN OPPENHEIMER ROAD, PASS CHICKE), ON THE LEFT, CROSS OVER THE FREEV PECTOON ROAD, PASS DEPT OF HOME AI RN INTO ISIPINGO OLD MAIN ROAD, TURN	E RIGH ETER` T JOII GHT, WAY S ROM EN LIC VAY, T FFAIR RIGH ITE. N	RN RIGHT INTO M14N PASS COASTAL COLLEGE HT, PASS KWASHABALALA, TURN LEFT INTO ATION ON THE RIGHT, TURN RIGHT NEXT TO Y ON THE RIGHT), PROCEED STRAIGHT TILL N M37, TURN RIGHT INTO PARKS BRIDGE INTO TURN LEFT INTO DICKEN ROAD, TURN RIGHT STATION, TURN RIGHT INTO ARBOUR ROAD, ARBOUR TOWN TAXI RANK CROSS ARBOUR CKEN ON THE RIGHT, PASS SHELL GARAGE FURN LEFT INTO KINGS WAY ROAD, PROCEED IS ON THE LEFT, PASS TRADE CENTRE ON THE IT TO PARDY ROAD INTO KWAMAKHUTHA TAXI O PICKING UP OF PASSENGERS BETWEEN TO ISIPINGO.APPROVED.

	transport Department: Transport Province of KwaZulu-Natal	GAZETTE LGKZNG19-2017- AUG REGION: ALL
12.6	ARBOURTOWN TO KWA MAKHUTHA.	
	FROM APPROVED TAXI IN ARBOURTOWN TURN RIGHT INTO M PROCEED STRAIGHT, PASS WOODHOUSE USING M37 PROCEE RIGHT INTO M37 KWAMAKHUTHA, TURN LEFT TO MAIN ROAD A RANK DIRECT AND RETURN USING THE SAME APPROVED ROU	D STRAIGHT AND TURN TO P14, THEN ND PROCEED TO KWA MAKHUTHA TAXI
12.7	KWAMAKHUTHA TO ATHLONE PARK VIA ARBOURTOWN.	
	FROM A REGISTERED TAXI RANK IN KWAMAKHUTHA TURN LEF PROCEED STRAIGHT PASS WOODHOUSE GARAGE, PASS THE RIGHT HAND SIDE, TURN LEFT TO CROSS OVER THE FREEWAY ROAD, PASSKINGSWAY HOSPITAL ON THE LEFT. TURN LEFT IN WARNER ROAD, TO ATHLONE PARK CENTRE IN RANK 66.FROM TURN LEFT INTO LINXOUT ROAD, TURN RIGHT INTO DICKING R TURN RIGHT INTO ABOUR ROAD AND PROCEED TO TAXI RANK KWAMAKHUTHA USING THE SAME ROUTEAPPROVEDCONDITIC RANK/PARK VEHICLES ACCORDING TO THE NUMBER OF BAYS	SOUTH GATE INDUSTRIAL AREA ON THE (AND TURN LEFT INTO KINGSWAY ITO KING ROAD TURN LEFT INTO I ATHLONE PARK CENTRE RANK 66, OAD, CROSS OVER THE FREEWAY, IN ARBOUTOWN, TURN TO DNS:THE APPLICANTS ARE ALLOWED TO

		transport Department: Transport Province of KwaZulu-Natal		GAZETTE LGKZNG19-2017- AUG REGION: ALL
1)	Application N	Number: APP0091134	2)	Gazette Number: LGKZNG19-2017-AUG
3)	ID NO. 79022	LFRED TIMOTHY NDWALANE 05286081 NOT AVAILABLE	4)	Applicant Address: P.O BOX70272 WARD 20 MBOTSHA LOCATION PORT SHEPSTONE 4240
5)	Existing Lice ID NO. NOT A	nce Holder: NOT APPLICABLE APPLICABLE	6)	Existing Licence Holder Address: NOT APPLICABLE
7)	Type of appli	ication: NEW OPERATING LICENCE	8)	Operating Licence Number: NOTAVAILABLE
9)	Vehicle Type	: OTHER	10)	1 X 0 (SEATED)
11)	Region: UGL	J-OGWINI		
12.1	PICK UP I	POINTS AND DROP OFF POINTS (IN THE M	ORNI	NG)
	FROM MADAKANE AREA BUS STOP 2, ALL CLOSE AND TO THE LAST BUS STOP MSANE BUS STOP HEADING TO MAIN ROAD CROSSING 1 BUS STOP ROAD OPPOSITE MPUNDE CLINIC MAVESHE BUS STRAIGHT TO TAXI RANK MTENGWANE BUS STOP BACK TO MURCHISON GETSI BUS STOP PICK UP, BUS STOP PICK UP AND MASHEMBENI BUS STOP MKHOLOMBE INTERSECTION (ROBOTS), TURN LE PICK UP, CARRY ON TO JOIN N2 AGAIN AND TAKE TO WETTERSON ROAD LEADING TO MARBURG. T SECONDARY SCHOOL DROP OFF, DRIVE DOWN D CARRY ON UNTIL YOU JOIN THE NEXT ROAD, TUF MILL ROAD TO JOIN BUCKINGHAM ROAD AND JOI CRESCENT ROAD DROP OFF STUDENTS AT MARI CRESCENT ROAD AND TURN RIGHT TO KENSING ROAD. DRIVE UP THE STEEP TO JOIN DAIRY ROA ROAD, CARRY ON UNTIL YOU COME TO T-JUNCTI ANGER PRIMARY SCHOOL DROP OFF. COME BAC DOWN THE ROAD UNTIL YOU COME TO THE INTE TO 4 WAY STOP AND TAKE LEFT TO JOIN DEEPVA SUPERMARKET. DRIVE DOWN TO THE NEXT STO MAIN ROAD LEADING TO TOWN (ESCOMBE STREE MITCHEL STREET AND TURN TO MC ARTHUR STF BAZLEY STREET, CROSS THE INTERSECTION ANI HEIGHTS PICK UP, DRIVE DOWN AND TURN LEFT UP THE ROAD LEADING BACK TO TOWN, CROSS LEFT TO RIBINSON ROAD AND JOIN REYNOLD ST ON UNTIL YOU TURN LEFT TO JOIN PELICAN ROA AND J HINDI PRIMARY. TURN LEFT ON PELICAN FR			P. LAST BUS STOP IN MADAKANE NOW CK UP, TURN RIGHT TO N2 HARDING MAIN PICK UP, TURN LEFT TO ORIBI GORGE ROAD JP, BACK ON ORIBI GORGE ROAD COMING LEFT TO N2 HARDING MAIN ROAD NKONKA P, DRIVE ALL THE WAY UP TP SAYITSHENI JOIN PALM DRIVE MERLEWOOD BUS STOP R MILL ROAD AND TAKE AN IMMEDIATE TURN FT TO DEEPVALLE ROAD AT MARBURG LLE ROAD AND TURN TO WILLOWPARK ROAD T TO PIONEEER ROAD CROSS THE SUGAR NEXT TURN. TURN RIGHT TO WIMPEY RIMARY SCHOOL, DRIVE DOWN WIMPEY OAD, TURN RIGHT AGAIN TO JOIN VENUS ER DAIRY ROAD, TURN RIGHT TO FRIESLAND D TAKE BRIGHTON ROAD LEADING TO R.A SAME ROAD TO JOIN DAIRY ROAD, DRIVE ON. CROSS TO JOIN PROTEA ROAD. COME DA GAIN AND PICK UP AND JOIN THE RN LEFT TO RYDER STREET, TURN RIGHT TO D CORNOR STREET AND RIGHT TO JOIN RIGHT TO JOIN RIDGE ROAD ATHLONE ZABETH ROAD SYCHELLES PICK UP. DRIVE ERSECTION INTO AIKEN STREET THEN TURN EADING TO ALBERSVILLE ROAD AND CARRY OP OFF AT PORT SHEPSTONE SECONDARY

-		transport		GAZETTE
9		Department: Transport		LGKZNG19-2017- AUG
-	AUGULAUE SUIT	Province of KwaZulu-Natal		REGION: ALL
1)	Application	Number: APP0091143	2)	Gazette Number: LGKZNG19-2017-AUG
3)	Applicant: H ID NO. 6803 Association	265392085	4)	Applicant Address: P O BOX 20161 ASHBURTON KWAZULU NATAL 3213
5)		ence Holder: NOT APPLICABLE APPLICABLE	6)	Existing Licence Holder Address: NOT APPLICABLE
7)	Type of app	lication: NEW OPERATING LICENCE	8)	Operating Licence Number: NOTAVAILABLE
9)	Vehicle Typ	e: MINIBUS	10)	1 X 12 (SEATED) + 0 (STANDING)
11)	Region: UM	GUNGUNDLOVU		
12.1	MR7, ED STREET OUTBOU BUS/TAX	ENDALE, LONGMARKET, RETIEF, PIETEF TAXI TERMINAL (KPC0023). JND: FROM SLATTER STREET TAXI TERI	rmaritz, Minal (ki	(KPE0033) VIA J1, J2, ROUTE 13 (KWAPATA), SLATTER TO (DESTINATION): SLATTER PC0023) VIA PIETERMARITZ, WEST STREET E 13 (KWAPATA), J2, J1 TO IMBALI UNIT J
	ROUTE 1 TO SLAT OUTBOU BUS/BUS UNIT CC	3 (KWAPATA), MR7,EDENDALE,PIETERM TER STREET TAXI TERMINAL (KPC0023 JND FROM: SLATTER STREET TAXI TER	MARITZBU 5). RMINAL (K _E, MR7, F C (KPE019	
	LONGRIE STREET, PASSEN	DGE TURN LEFT TO JOIN R33, STRAIGHT TURN RIGHT INTO KRUGER STREET, S	T TO PAU TRAIGHT	INTO THE RANK, DROP AND PICK
	FROM LU TURN LE	JJOJWANA, PIENSRAND ROAD P271, TU	RN LEFT	VED TAXI RANK IN PAULPIETTERSBURG TO JOIN R33, STRAIGHT INTO MARK STREET, HE TAXI RANK, DROP AND PICK PASSENGERS, 977,KZNBRCEMP00000326,
	FROM M. STREET,	ANGOSUTHU INTO PIENSRANS ROAD P	271, TURI RIGHT INT	O TAXI RANK, DROP AND PICK PASSENGERS,
	OPHUZA TURN IN DROP AN	NE, JOIN PIENSRAND ROAD P271, TURN	N LEFT TO O KERK S	E DTAXI RANK IN PAULPIETTERSBURG FROM) JOIN R33, STRAIGHT INTO MARK STREET, STREET, TURN RIGHT INTO THE TAXI RANK, 9, KZNBRCEMP00000401,
	TURN LE INTO KR UBIVANY APPROV UUBIVAN STREET,	FT TO JOIN R33 STRAIGHT INTO MARK S UGER STREET, INTO THE RANK, PICK AI ANA - PAULPIETERSBURG ,2207J92207 ED TAXI RANK AT UBIVANYANA T APPRI	STREET, ND DROP J90005298 OVED TA GHT TO PA	30, KZNBRCEMP00000403, NULL, 12. "FROM XI RANK IN PAULPIETTERSBURG FROM AULPIETTERSBURG, TURN LEFT TO HIGH

	transport Department: Transport Province of KwaZulu-Natal			GAZETTE LGKZNG19-2017- AUG REGION: ALL
1) Application	Number: APP0091144	2)	Gazette Number: LG	KZNG19-2017-AUG
3) Applicant: H' ID NO. 68032 Association:	65392085	4)	Applicant Address: BOX 20161 ASHBURTON KWAZULU NATAL 3213	
5) Existing Lice ID NO. NOT A	nce Holder: NOT APPLICABLE APPLICABLE	6)	Existing Licence Hol NOT APPLICABLE	der Address:
7) Type of appl	ication: NEW OPERATING LICENCE	8)	Operating Licence N	umber: NOTAVAILABLE
9) Vehicle Type	: MINIBUS	10)	1 X 12 (SEATED) + 0	(STANDING)
11) Region: UMC	GUNGUNDLOVU			
MR7, EDE STREET OUTBOU BUS/TAXI	D: FROM IMBALI UNIT J TERMINUS MAQELE INDALE, LONGMARKET, RETIEF, PIETERM/ FAXI TERMINAL (KPC0023). ND: FROM SLATTER STREET TAXI TERMIN STATION, WEST, LOOP, EDENDALE, MR7, S MAQELENI J1 (KPE0033).	ARITZ AL (K	, SLATTER TO (DESTII PC0023) VIA PIETERM	NATION): SLATTER
INBOUNE ROUTE 13 TO SLAT OUTBOU BUS/BUS UNIT CC- PAULPIET FROM AP LONGRID STREET, PASSENG LUJOJWA FROM AP FROM LU TURN LEF MANGOS FROM AP FROM MA STREET, OPHUZAN TURN INT DROP AN PAULPIET FROM AP TURN LEF	MBALI CC ROUTE 2 D FROM: IMBALI UNIT CC - THWALA VICINIT 3 (KWAPATA), MR7,EDENDALE,PIETERMAR TER STREET TAXI TERMINAL (KPC0023). ND FROM: SLATTER STREET TAXI TERMIN TAXI STATION, WEST, LOOP, EDENDALE, I THWALA VINICITY -IMBALENHLE CLINIC (K TERSBURG,2207J92207J900052975,KZNBRO PROVED TAXI RANK AT LONGRIDGE TO AI GE TURN LEFT TO JOIN R33, STRAIGHT TO TURN RIGHT INTO KRUGER STREET, STRA SERS, NA - PAULPIETERSBURG,2207J92207J9000 PROVED TAXI RANK AT LUJOJWANA TO AI JOJWANA, PIENSRAND ROAD P271, TURN FT INTO JOUBERT STREET, TURN RIGHT IN UTHU - PAULPIETERSBURG,2207J92207J9000 PROVED TAXI RANK AT MANGOSUTHU TO NGOSUTHU INTO PIENSRANS ROAD P271 TURN INTO JOUBERT STREET, TURN RIGHT IN UTHU - PAULPIETERSBURG,2207J92207J9000 PROVED TAXI RANK AT MANGOSUTHU TO NGOSUTHU INTO PIENSRANS ROAD P271 TURN INTO JOUBERT STREET, TURN RIGH IE - PAULPIETERSBURG,2207J92207J90005 PROVED TAXI RANK AT OPHUZANE TO AP IE, JOIN PIENSRAND ROAD P271, TURN RIGH IE - PAULPIETERSBURG,2207J92207J90005 PROVED TAXI RANK AT OPHUZANE TO AP IE, JOIN PIENSRAND ROAD P271, TURN LE TO JOUBERT STREET, TURN RIGHT INTO K D PICK PASSENGERS, TERSBURG - THOLAKELE, 2207J92207J9000 PROVED TAXI RANK IN THOLAKELE TO PA IST TO JOIN R33 STRAIGHT INTO MARK STF JGER STREET, INTO THE RANK, PICK AND ANA - PAULPIETERSBURG,2207J92207J9005 D TAXI RANK AT UBIVANYANA T APPROVE YANA TURN LEFT TO JOIN R33, STRAIGHT	APPE APPRO AIGHT A	JRG,RETIEF, PIETERN (PC0023) VIA: PIETERI ROUTE 13 (KWAPATA) 90),LONGRIDGE - 00000322, VED TAXI RANK IN PA LPIETTERSBURG, TUI INTO THE RANK, DRO 6,KZNBRCEPM0000039 VED TAXI RANK IN PA TO JOIN R33, STRAIG HE TAXI RANK, DROP 977,KZNBRCEMP000004 ROVED TAXI RANK IN PAL 0 TAXI RANK, DROP 977,KZNBRCEMP00000400 (E DTAXI RANK IN PAL 0 JOIN R33, STRAIGHT STREET, TURN RIGHT 9, KZNBRCEMP000004 ETERSBURG JOIN PIE TURN LEFT INTO HIG PASSENGERS, 80, KZNBRCEMP000000 XI RANK IN PAULPIET	MARITZBURG SLATTER MARITZ, WEST STREET THWALA TO IMBALI ULPIETTERSBURG FROM RN LEFT TO HIGH DP AND PICK 96, ULPIETTERSBURG HT INTO MARK STREET, AND PICK PASSENGERS, 0326, PAULPIETTERSBURG IGHT INTO MARK AND PICK PASSENGERS, 0 ULPIETTERSBURG FROM INTO MARK STREET, INTO THE TAXI RANK, 101, INSRAND ROAD P271, H STREET, TURN LEFT 0403, NULL, 12. "FROM TERSBURG FROM

		transport Department: Transport Province of KwaZulu-Natal		GAZETTE LGKZNG19-2017- AUG REGION: ALL
1)	Application	Number: APP0091217	2)	Gazette Number: LGKZNG19-2017-AUG
3)	Applicant: S ID NO. 8708 Association		4)	Applicant Address: P O BOX 2523 PINETOWN KWA-ZULU NATAL 3610
5)		ence Holder: NOT APPLICABLE APPLICABLE	6)	Existing Licence Holder Address: NOT APPLICABLE
7)	Type of app	lication: NEW OPERATING LICENCE	8)	Operating Licence Number: NOTAVAILABLE
9)	Vehicle Typ	e: MINIBUS	10)	1 X 15 (SEATED) + 0 (STANDING)
11)	Region: DU	RBAN WEST		
12.1	DASSEN	HOEK TO PINETOWN VIA GERMANY.		
	FROM DASSENHOEK TAXI RANK TURN LEFT INTO MILKY WAY, PROCEED AND TURN LEFT INTO OR RICHMOND ROAD M1 WHICH BECOMES RICHMOND ROAD THEN TURN LEFT INTO GLENUEGIE R TURN RIGHT INTO LAUTH AND THEN LEFT INTO CROMPTON STREET, TURN LEFT INTO SHEPSTO ROAD, RIGHT INTO ESCOMBE ROAD AND LEFT INTO CHELSEA AVENUE AND LEFT INTO NEW GERMANY SHOPPING CENTRE. RETURN: FROM NEW GERMANY DROP OFF/PICK UP POINT TURN RIGHT INTO CHELASEA AVENUE AND TH RIGHT INTO ESCOMBE ROAD, LEFT INTO SHEPSTONE ROAD AND RIGHT INTO CROMPTON PROC AND TURN RIGHT INTO OLD MAIN ROAD THEN LEFT INTO ANDERSON STREET TAXI RANK IN PINETOWN, TURN LEFT INTO OLD MAIN ROAD WHICH BECOME RICHMOND ROAD M1 THEN THE IS THE SAME AS FORWARD ROUTE.			
12.2 FROM DASSENHOEK TAXI RANK INTO MILKY WAY, PROCEED STRAIGHT AND TURN LEFT INT RICHMOND ROAD M1 WHICH BECOMES RICHMOND ROAD, TURN RIGHT ONTO THE N3 FREE RAMP TOWARDS DURBAN, PROCEED ALONG OLD DUTCH ROAD WHICH BECOMES ALICE ST THEN RIGHT INTO MARKET ROAD AND RIGHT AGAIN INTO SERVICE ROAD THEN PROCEED UNIVERSITY AVENUE RANK NO.98 FROM RANK NO.98 UNIVERSITY AVENUE TURN RIGHT INTO LANCERS ROAD AND RIGHT INT ROAD THEN INTO CANON GATE ROAD AND PROCEED ONTO THE N3 FREE WAY RAMP, PROC ALONG N3 FREE WAY AND TURN LEFT INTO RICHMOND ROAD M1 WHICH BECOMES OLD RIC ROAD, TURN RIGHT ONTO MILKY WAY THEN THE REST IS THE SAME AS FORWARD ROUTE.		D, TURN RIGHT ONTO THE N3 FREE WAY H ROAD WHICH BECOMES ALICE STREET O SERVICE ROAD THEN PROCEED TO ITO LANCERS ROAD AND RIGHT INTO ALIWAL NTO THE N3 FREE WAY RAMP, PROCEED ROAD M1 WHICH BECOMES OLD RICHMOND		
12.3	DASSEN	HOEK TO WESTMEAD VIA MARIANRIDGE,	KTT, N	IPA AND SURPRISE FARM.
	BECOME	DASSENHOEK TAXI RANK PROCEED ALON ES RICHMOND ROAD, TURN LEFT INTO SW TO GILITS ROAD AND LEFT INTO WESTMEA	ANFIE	LD ROAD, LEFT INTO AUBREY ROAD THEN
				NFIELD ROAD, RIGHT INTO RICHMOND ROAD, D PROCEED TO DASSENHOEK.

			transport Department: Transport Province of KwaZulu-Natal		GAZE LGKZNG19-2 AUG REGION: AL	2017-
1)	Ap	plication N	Number: APP0091220	2)	Gazette Number: LGKZNG19-2017	-AUG
3)			4)	Applicant Address: PO BOX 5177 DURBAN 4001		
5)	5) Existing Licence Holder: NOT APPLICABLE ID NO. NOT APPLICABLE			6)	Existing Licence Holder Address: NOT APPLICABLE	
7)	Ту	pe of appli	cation: NEW OPERATING LICENCE	8)	Operating Licence Number: NOTA	VAILABLE
9)	Ve	hicle Type	: MINIBUS	10)	1 X 13 (SEATED) + 0 (STANDING)	
11)	Re	gion: DUR	BAN WEST			
12.1	l	-	ASSENHOEK TO POINT WITHIN PROVINCE ENGERS EN ROUTE.	OF K	ZN ONLY.NO PICKING UP OR SETTI	NG DOWN
12.2	2	DASSENH	IOEK TO WESTMEAD VIA MARIANRIDGE, K	KTT, N	PA AND SURPRISE FARM.	
		BECOMES LEFT INTO RETURN. FROM: V	ASSENHOEK TAXI RANK PROCEED ALON S RICHMOND ROAD, TURN LEFT INTO SWA D GILITS ROAD AND LEFT INTO WESTMEA VESTMEAD TAXI STOP TURN RIGHT INTO S ECOMES M1, TURN RIGHT INTO MILKY WA	ANFIE D TAX SWAN	LD ROAD, LEFT INTO AUBREY ROA (I STOP. IFIELD ROAD, RIGHT INTO RICHMO	D THEN
12.3	3	RICHMON RAMP TO THEN RIG UNIVERSI FROM RA ROAD TH ALONG N	SSENHOEK TAXI RANK INTO MILKY WAY, ID ROAD M1 WHICH BECOMES RICHMONE WARDS DURBAN, PROCEED ALONG OLD I GHT INTO MARKET ROAD AND RIGHT AGAI ITY AVENUE RANK NO.98 NK NO.98 UNIVERSITY AVENUE TURN RIG EN INTO CANON GATE ROAD AND PROCE 3 FREE WAY AND TURN LEFT INTO RICHM IRN RIGHT ONTO MILKY WAY THEN THE R) ROA DUTCI N INT HT IN ED OM	D, TURN RIGHT ONTO THE N3 FREI H ROAD WHICH BECOMES ALICE S O SERVICE ROAD THEN PROCEED TO LANCERS ROAD AND RIGHT IN NTO THE N3 FREE WAY RAMP, PRO ROAD M1 WHICH BECOMES OLD R	E WAY TREET TO TO ALIWAL DCEED ICHMOND
12.4	ŀ	DASSEN	HOEK TO PINETOWN VIA GERMANY.			
		FROM DASSENHOEK TAXI RANK TURN LEFT INTO MILKY WAY, PROCEED AND TURN LEFT INTO OLD RICHMOND ROAD M1 WHICH BECOMES RICHMOND ROAD THEN TURN LEFT INTO GLENUEGIE ROAD, TURN RIGHT INTO LAUTH AND THEN LEFT INTO CROMPTON STREET, TURN LEFT INTO SHEPSTONE ROAD, RIGHT INTO ESCOMBE ROAD AND LEFT INTO CHELSEA AVENUE AND LEFT INTO NEW GERMANY SHOPPING CENTRE.				GIE ROAD, PSTONE
	RETURN:					
		RIGHT IN AND TURI PINETOW	W GERMANY DROP OFF/PICK UP POINT T TO ESCOMBE ROAD, LEFT INTO SHEPSTO N RIGHT INTO OLD MAIN ROAD THEN LEF N, TURN LEFT INTO OLD MAIN ROAD WHI ME AS FORWARD ROUTE.	NE RO	DAD AND RIGHT INTO CROMPTON D ANDERSON STREET TAXI RANK	PROCEED IN

		transport Department: Transport Province of KwaZulu-Natal		GAZETTE LGKZNG19-2017- AUG REGION: ALL	
1)	Application	Number: APP0091222	2)	Gazette Number: LGKZNG19-2017-AUG	
3)	Applicant: G ID NO. 7512 Association	GS ZUMA 275316088 : DASSENHOEK TAXI ASSOCIATION	4)	Applicant Address: PO BOX 5177 DURBAN 4001	
5)		ence Holder: NOT APPLICABLE APPLICABLE	6)	Existing Licence Holder Address: NOT APPLICABLE	
7)	Type of app	lication: NEW OPERATING LICENCE	8)	Operating Licence Number: NOTAVAILABLE	
9)	Vehicle Type	e: MINIBUS	10)	1 X 15 (SEATED) + 0 (STANDING)	
11)	Region: DUI	RBAN WEST			
12.1	DASSEN	IHOEK TO PINETOWN VIA GERMANY.			
	FROM DASSENHOEK TAXI RANK TURN LEFT INTO MILKY WAY, PROCEED AND TURN LEFT INTO OU RICHMOND ROAD M1 WHICH BECOMES RICHMOND ROAD THEN TURN LEFT INTO GLENUEGIE RO TURN RIGHT INTO LAUTH AND THEN LEFT INTO CROMPTON STREET, TURN LEFT INTO SHEPSTON ROAD, RIGHT INTO ESCOMBE ROAD AND LEFT INTO CHELSEA AVENUE AND LEFT INTO NEW GERMANY SHOPPING CENTRE. RETURN: FROM NEW GERMANY DROP OFF/PICK UP POINT TURN RIGHT INTO CHELASEA AVENUE AND THE RIGHT INTO ESCOMBE ROAD, LEFT INTO SHEPSTONE ROAD AND RIGHT INTO CROMPTON PROCE				
	PINETOV	RN RIGHT INTO OLD MAIN ROAD THEN LEF VN, TURN LEFT INTO OLD MAIN ROAD WHI AME AS FORWARD ROUTE.		D ANDERSON STREET TAXI RANK IN ECOME RICHMOND ROAD M1 THEN THE REST	
12.2	RICHMO RAMP TO THEN RIG	ASSENHOEK TAXI RANK INTO MILKY WAY, ND ROAD M1 WHICH BECOMES RICHMONE WARDS DURBAN, PROCEED ALONG OLD I GHT INTO MARKET ROAD AND RIGHT AGAI SITY AVENUE RANK NO.98) ROA DUTC	H ROAD WHICH BECOMES ALICE STREET	
	ROAD TH ALONG N	IEN INTO CANON GATE ROAD AND PROCE	ed of Iond I	ROAD M1 WHICH BECOMES OLD RICHMOND	
12.3	DASSEN	HOEK TO WESTMEAD VIA MARIANRIDGE, P	KTT, N	PA AND SURPRISE FARM.	
	FROM: DASSENHOEK TAXI RANK PROCEED ALONG MULKY AND TURN LEFT INTO M1 WHICH BECOMES RICHMOND ROAD, TURN LEFT INTO SWANFIELD ROAD, LEFT INTO AUBREY ROAD THEN LEFT INTO GILITS ROAD AND LEFT INTO WESTMEAD TAXI STOP. RETURN.				
		WESTMEAD TAXI STOP TURN RIGHT INTO ECOMES M1, TURN RIGHT INTO MILKY WA		FIELD ROAD, RIGHT INTO RICHMOND ROAD, PROCEED TO DASSENHOEK.	
12.4	-	ASSENHOEK TO POINT WITHIN PROVINCE ENGERS EN ROUTE.	OF K	ZN ONLY.NO PICKING UP OR SETTING DOWN	

	transport Department: Transport Province of KwaZulu-Natal		GAZETTE LGKZNG19-2017- AUG REGION: ALL	
1)	Application Number: APP0091246	2)	Gazette Number: LGKZNG19-2017-AUG	
3)	Applicant: TM NZIMANDE ID NO. 7302195403087 Association: DASSENHOEK TAXI ASSOCIATION	4)	Applicant Address: 23 MCIVER ROAD ASHLEY,PINETOWN KWA ZULU NATAL	
5)	5) Existing Licence Holder: NOT APPLICABLE ID NO. NOT APPLICABLE		3610 Existing Licence Holder Address: NOT APPLICABLE	
7)	Type of application: NEW OPERATING LICENCE	8)	Operating Licence Number: NOTAVAILABLE	
9)	Vehicle Type: MINIBUS	10)	1 X 15 (SEATED) + 0 (STANDING)	
11)	Region: DURBAN WEST			
	FROM DASSENHOEK TAXI RANK TURN LEFT INTO RICHMOND ROAD M1 WHICH BECOMES RICHMON TURN RIGHT INTO LAUTH AND THEN LEFT INTO O ROAD, RIGHT INTO ESCOMBE ROAD AND LEFT IN GERMANY SHOPPING CENTRE. RETURN: FROM NEW GERMANY DROP OFF/PICK UP POINT RIGHT INTO ESCOMBE ROAD, LEFT INTO SHEPST AND TURN RIGHT INTO OLD MAIN ROAD THEN LE PINETOWN, TURN LEFT INTO OLD MAIN ROAD W IS THE SAME AS FORWARD ROUTE.	ND ROA CROMPT ITO CHE TONE R FONE R EFT INT HICH BE	D THEN TURN LEFT INTO GLENUEGIE ROAD, ON STREET, TURN LEFT INTO SHEPSTONE ELSEA AVENUE AND LEFT INTO NEW RIGHT INTO CHELASEA AVENUE AND THEN DAD AND RIGHT INTO CROMPTON PROCEED O ANDERSON STREET TAXI RANK IN ECOME RICHMOND ROAD M1 THEN THE REST	
12.2	 FROM DASSENHOEK TAXI RANK INTO MILKY WAY, PROCEED STRAIGHT AND TURN LEFT INTO OLD RICHMOND ROAD M1 WHICH BECOMES RICHMOND ROAD, TURN RIGHT ONTO THE N3 FREE WAY RAMP TOWARDS DURBAN, PROCEED ALONG OLD DUTCH ROAD WHICH BECOMES ALICE STREET THEN RIGHT INTO MARKET ROAD AND RIGHT AGAIN INTO SERVICE ROAD THEN PROCEED TO UNIVERSITY AVENUE RANK NO.98 FROM RANK NO.98 UNIVERSITY AVENUE TURN RIGHT INTO LANCERS ROAD AND RIGHT INTO ALIW/ ROAD THEN INTO CANON GATE ROAD AND PROCEED ONTO THE N3 FREE WAY RAMP, PROCEED ALONG N3 FREE WAY AND TURN LEFT INTO RICHMOND ROAD M1 WHICH BECOMES OLD RICHMONI ROAD, TURN RIGHT ONTO MILKY WAY THEN THE REST IS THE SAME AS FORWARD ROUTE. 			
12.3	DASSENHOEK TO WESTMEAD VIA MARIANRIDGE	, KTT, N	PA AND SURPRISE FARM.	
	 DASSENHOEK TO WESTMEAD VIA MARIANRIDGE, KTT, NPA AND SURPRISE FARM. FROM: DASSENHOEK TAXI RANK PROCEED ALONG MULKY AND TURN LEFT INTO M1 WHICH BECOMES RICHMOND ROAD, TURN LEFT INTO SWANFIELD ROAD, LEFT INTO AUBREY ROAD THEN LEFT INTO GILITS ROAD AND LEFT INTO WESTMEAD TAXI STOP. RETURN. FROM: WESTMEAD TAXI STOP TURN RIGHT INTO SWANFIELD ROAD, RIGHT INTO RICHMOND ROAD, WHICH BECOMES M1, TURN RIGHT INTO MILKY WAY AND PROCEED TO DASSENHOEK. 			
12.4	FROM DASSENHOEK TO POINT WITHIN PROVINC OF PASSENGERS EN ROUTE.	CE OF K	ZN ONLY.NO PICKING UP OR SETTING DOWN	

		transport Department: Transport Province of KwaZulu-Natal			GAZETTE LGKZNG19-2017- AUG REGION: ALL
1)	Application N	Number: APP0091275	2)	Gazette Number: LG	KZNG19-2017-AUG
3)	Applicant: SI ID NO. 74031 Association: DISTANCE A	15406083 MTUBATUBA TAXI OWNERS L&L	4)	Applicant Address: P.O. BOX 321 ST LUCIA 3936	
5)	Existing Lice ID NO. NOT A	nce Holder: NOT APPLICABLE APPLICABLE	6)	Existing Licence Hol NOT APPLICABLE	der Address:
7)	Type of appli	cation: NEW OPERATING LICENCE	8)	Operating Licence N	umber: NOTAVAILABLE
9)	Vehicle Type	: MINIBUS	10)	1 X 15 (SEATED) + 0	(STANDING)
11)	Region: UMK	HANYAKUDE			
12.1	MTUBATU	JBATO DURBAN.			
	ROAD, TU TO ROAD CAN ONL DURBAN, ROAD, TU	APPROVED TAXI RANK IN MTUBATUBA, TU IRN RIGHT ON P237 ROAD, JOIN N2 ROAD R102, PASS EMPANGENI, STANGER, TON Y BE DONE) THAN JOIN M41 ROAD, PASS TURN RIGHT ON ARGYLE STREET, TURN IRN RIGHT TO ALICE STREET STRAIGHT T RAIGHT TO DURBAN STATION AND RETU NTS.	, TURI GAAT GATE LEFT O UM	N LEFT, STRAIGHT EM , VERULAM (DROPPIN WAY AND JOIN M4, PF ON UMNGENI ROAD, I NGENI, TURN LEFT, P	PANGENI, TURN RIGHT IG OFF PASSENGERS ROCEED STRAIGHT TO PROCEED TO LEOPARD ROCEED TO UMNGENI
	RESTRIC	TIONS: NO PICKING UP ALONG THE ROUT	E.		
	ALTERNA	TIVE ROUTE.			
	RIVERVIE MTHUNZI STRAIGH ROAD, TU	PROVED TAXI RANK IN MTUBATUBA, TUR W ROAD, TURN RIGHT ON P237 ROAD, JC NI TOLLGATE, MVOTI PLAZA, TURN LEFT (T TO DURBAN, JOIN ARGYLE STREET, TUI IRN RIGHT PROCEED TO WARWICK AVEN I ROAD, TURN LEFT, PROCEED ON UMNGI	DIN N2 DN M4 RN LE UE, TU	, PROCEED STRAIGHT ROAD, PASS BALLITC FT UMNGENI ROAD, P JRN RIGHT ALICE STF	T ON FREEWAY, PASS D, MHLANGA, LALUCIA, ROCEED LEOPARD REET, STRAIGHT TO
	ALTERNA	TIVE ROUTE.			
	FROM APPROVED TAXI RANK IN MTUBATUBA, TURN LEFT ON INYATHI ROAD, TURN LEFT ON RIVERVIEW, TURN RIGHT ON P237 ROAD, JOIN N2, TURN LEFT, PROCEED STRAIGHT PASS MTHUNZ TOLLGATE, UMVOTI PLAZA, TONGATHI TOLLGATE PROCEED STRAIGHT, TURN LEFT ON ROAD R102, PROCEED STRAIGHT AND JOIN UMNGENI ROAD, TURN LEFT PROCEED AND UMNGENI ROAD, STRAIGHT TO DURBAN STATION AND RETURN.			AIGHT PASS MTHUNZINI I LEFT ON ROAD R102,	
		OPPING OF PASSENGERS IS ALLOWED.			
12.2	RIVERVIE ROAD R1	PROVED TAXI RANK IN MTUBATUBA, TUR W ROAD, TURN RIGHT ON P237 ROAD, JC 02, PASS EMPANGENI, PASS GINGINDLOV TAXI RANK AND RETURN.	IN N2	BEFORE EMPANGEN	II, TURN RIGHT, JOIN
	RESTRIC	TION: ONLY DROPPING OF PASSENGERS	IS ALL	OWED.	
12.3	MTUBATU	JBA TO EMPANGENI.			
	RIVERVIE RIGHT TC	APPROVED TAXI RANK IN MTUBATUBA, TU W ROAD, TURN RIGHT ON P237 ROAD, JC) JOIN ROAD R102, PROCEED STRAIGHT T RETURN BACK ON TURNER ROAD, TURN L	OIN N2	, TURN LEFT AND PRO PANGENI, TAKE TURN	ÓCEED STRAIGHT, TURN IER ROAD, STRAIGHT TO

		transport		~ A 7FTTF
25		transport Department:		GAZETTE
		Transport		LGKZNG19-2017- AUG
ALCOSOL OF	AND SAUTE	Province of KwaZulu-Natal		REGION: ALL
12.4	MTUBAT	JBA TO RICHARDSBAY.		
	TURN RIG	HT ON P237 ROAD, JOIN N2, T	TUBA, TURN LEFT INYATHI ROAD, LE JRN LEFT, PROCEED STRAIGHT, TUF ROCEED ON ROAD P517,CROSS N2, J	RN RIGHT ON D249,
12.5	ΜΤυβΑΤι	IBA TO HLABISA.		
	TAXI RAN		TUBA TO APPROVED TAXI RANK IN H OSS HIGHWAY, TURN LEFT JOIN RO HLABISA AND RETURN.	
12.6	MTUBAT	JBA TO NONGOMA.		
	MTUBATU ROAD P2 STRAIGH	IBA TAXI RANK, JOIN INYATHI 35/1, PASS HLABISA, NO PICKI I TO ROAD P235/1, PROCEED	TUBA TO APPROVED TAXI RANK IN I ROAD, TURN RIGHT ON RIVERVIEW F NG UP ANDDROPPING OFF OF PASS STRAIGHT TO NONGOMA TAXI RANK	ROAD, STRAIGHT TO JOIN ENGERS, PROCEED
12.7	7. MTUBA	TUBA TO HLUHLUWE.		
	MTUBATU RIVERVIE	IBA TAXI RANK, STRAIGHT TO	TUBA TO APPROVED TAXI RANK IN I JOHN ROSS HIGHWAY, JOIN ROAD F ROCEED STRAIGHT JOINING N2 ROA E TAXI RANK AND RETURN.	2327, TURN LEFT JOINING
12.8	8. FROM I	WAMAZIBUKO TAXI RANK TO	MTUBATUBA TAXI RANK.	
	ECHIBINI	-	AZIBUKO TO APPROVED TAXI RANK I 5/1, AND PASS MPUKUNYONI, MADID MTUBATUBA TAXI RANK.	,
12.9	FROM SC	MKHELE TAXI RANK TO MTUB	ATUBA TAXI RANK.	
	STRAIGH MANYAM	T TO ROAD P235/1, PASS MGW	IELE TO APPROVED TAXI RANK IN M AZENI SCHOOL, MGEZA, NKWALINI, HE BOTTLE STORE, MASUKU DIRECT	MDOLOMBA, NINELA
12.10	FROM PH	IAPHASI TAXI RANK TO MTUB	ATUBA TAXI RANK.	
	STORE, E ESIGQOK STATION,	UTCH REFORM CHURCH, KWA WENI, NKOMBOSE, MNYAKAZI	ASI TO APPROVED TAXI RANK IN MT ASHANDU STORE, JOIN ROAD P484, \ , MDUNGE BUTCHERY, EMNGAMAZII TURN LEFT ON RIVERVIEW ROAD, TU RANK AND RETURN.	VIA SWELIHLE STORE, NI, FOUR OF US SERVICE
	ALTERNA	TIVE ROUTE		
	ROAD VIA	MYAKAZA, NKOMBOSE, BHOB W ROAD AND TURN RIGHT TO	ASI TO APPROVED TAXI RANK IN MT 30ZA, CROSS N2 AND JOIN ROAD P2 JOIN INYATHI ROAD, AND TURN RIG 1T TO MTUBATUBA TAXI RANK AND F	37 TURN LEFT ON HT AGAIN TO JOIN
12.11	FROM TA	XI RANK IN RIVERVIEW TO MT	JBATUBA TAXI RANK.	
			/IEW TO APPROVED TAXI RANK IN M RIMARY SCHOOL, DIRECT TO MTUB	
12.12	FROM TA	XI RANK IN VULAMEHLO TO M	TUBATUBA TAXI RANK.	
			EHLO, PASS EMALANDA H.P.SCHOO AD P235, STRAIGHT TO MTUBATUBA	

		transport Department: Transport		GAZETTE
	NE SUIT	Province of KwaZulu-Nata	I	AUG REGION: ALL
12.13	FROM TA	XI RANK IN KWAMSANE TO	OWNSHIP TO MTUBATUBA TAXI RA	NK.
	FROM MT TURN RIG SUPERM	UBATUBA TAXI RANK, TUR HT ON ROAD P237, TURN	UBATUBA TO APPROVED TAXI RAN IN LEFT ON INYATHI ROAD, TURN L LEFT ON N2 ROAD PASS FOUR OF RN TO THE TAXI RANK AND RETUR	EFT ON RIVERVIEW ROAD, THEN US, MKHONZA, EGUGULETHU
12.14	MTUBATU JOIN N2 F	IBA, PASS NKUNDUSI, QAK	UNDUSI, JOIN ROAD D1992 TO APP WINI, MFEKAYI, EMPANGENI, JOIN ROAD P237, NQIMULANE, TURN RIC NK AND RETURN.	ROAD P380, TURN RIGHT TO
12.15	ST LUCIA			
		37 STRAIGHT TO MTUBA TA	LUCIA TO APPROVED TAXI RANK II AXI RANK AND RETURN (NO INTERI	
12.16	FROM MA	CHIBINI TO MTUBATUBA T	AXI RANK	
	PASS NKO STRAIGH ESIGQOG	DNYANE H.P.SCHOOL, EMA F AND JOIN P235/1 ROAD A	EMBENI TO APPROVED TAXI RANK NDLENI STORE, GUGULETHU STO ND TURN RIGHT VIA BHEDANGAYE T TO MTUBATUBA, TURN RIGHT ON TURN	RE, MLAMULI L.P. SCHOOL, GO E, QUBUKA, MGXANYINI,
12.17	FROM TA	XI RANK IN GUNJANENI TO	MTUBATUBA TAXI RANK	
	MTSHENG KWAMAK P348 VIA ESHESHE KWAZON	GWANA, PASS KWADLAMIN DTI NGENZENI, KWAGUMB EGEDENI ESIQIWINI, GUNJ VENI, KWAXULU, KWADINO DI, EPHAYINDINI, KWAQUB	NJANENI TO APPROVED TAXI RAN II, KWAMBUYISA, KWAMANQELE, K I, KWAMABHALANE, KWASHOZI, KV ANENI H.P.SCHOOL, KWAHLUMIZIN GA, KWASHANGASE, KWAMANQELI UKA, JOIN ROAD P235/1 PASS EMG IN RIGHT JOHN ROSS HIGHWAY DI	WANKANYEZI, EGOSPEL, VAMAFELENTWENI, JOIN ROAD NQ, EMBENGENI, KWANKOSI, E, KWAFUKULA, EPARADAYISI, GXANYINI, ESIGQOGQOGQOWENI,
12.18	FROM TA	XI RANK IN MANANDINI TO	MTUBATUBA TAXI RANK	
	KWANDO EMATSHA	DA, MTHIYANE, VUMASE, N LINI, KWAZULU, TURN LEF	NANDI TO APPROVED TAXI RANK I INTAMBO, KWILIZA, JOIN N2 ROAD T ON ROAD P235/1, TURN LEFT ON AIGHT TO MTUBATUBA TAXI RANK A	, TURN RIGHT PASS I ROAD P237 AND TURN RIGHT
12.19	FROM TA	XI RANK IN KWAMSHAYA T	O MTUBATUBA TAXI RANK	
	MKHIZE, S TRADING LEFT, STI	SAGM CHURCH, NDLOVU M STORE, PASS BHOBOZA C	YA SCHOOL, MBUYASE, MGENGE, IAJAMISA, MTHIYANE, ESIPHEKEPI ROSS ROADS, GO STRAIGHT JOIN NYATHI ROAD, RIGHT ON JOHN RO RN.	HEKENI, GEZINHLINIZIYO IING RIVERVIEW ROAD, TURN
12.20	MCHAKN D495 TUR MGUNDA	VINI SCHOOL, KWAJUBISA N RIGHT PASS KWAMAFUL	ASELA TO APPROVED TAXI RANK STORE, ZENZELE, ETHAYINI, KWA LEKA CROSS ROAD, MNGOMEZULU ORE, KWANGQIMLANE MARKET TH I RANK AND RETURN.	NDABANDABA AND JOIN RAOD J, MCHAKWINI MARKET,

	transport Department: Transport Province of KwaZulu-Natal	GAZETTE LGKZNG19-2017- AUG REGION: ALL
12.21	FROM TAXI RANK IN NTONDWENI TO MTUBATUBA TAXI RANK.	
	FROM APPROVED TAXI RANK NTONDWENI TO APPROVED TAXI RANK STORE ON ROAD D495, DUMA SCHOOL, MEYIWA, BUTHELEZI, HLAZANI HIGH SCHOOL, WOZA STORE, EMBONGOLWENI AND KOIN RAOD D1913 STORE, NDIMANDE BRIDGE, SEBENZANATHI TEA ROOM, MANZAMNANI NDIMANDE BRIDGE, SEBENZANATHI TEA ROOM, MANZAMNANDI SCHO BHEKUMUSA CHURCH, QEDUMONA STORE, EZAGILENI, EMGANWINI E RIVER STRAIGH TO JOIN N2 ROAD AND TURN RIGHT AT KWASQUMBE I NKODIBE INTERSECTION TO JOIN ROAD P235/1DIRECT TO MTUBATUB/	E, SIKOTHINI STORE, NDIMANDE 3 TURN RIGHT PASS KHULEKANI DI SCHOOL, KHULEKANI STORE, OL, MBONGWENI SCHOOL, MKHUHLWINI, CROSS IHLAZANE INTERSECTION THEN LEFT AT
12.22	FROM MTUBATUBA TAXI RANK TO POINTS WITHIN THE PROVINCE OF PICKING UP OR SETTING DOWN OF PASSENGERS EN ROUTE. BHEKUZULU TAXI RANK - MTUBATUBA TAXI RANK, 220744220744000534 FROM TAXI RANK IN BHEKUZULU TO MTUBATUBA TAXI RANK FROM AF BHEKUZULU TO APPROVED TAXI RANK IN MTUBATUBA, PASS ENKOSI, TURN LEFT ON ROAD P235 1 VIA KWANINELA MANYAMFU, THANDANAN MTUBATUBA TAXI RANK AND RETURN NKUNDUSI TAXI RANK - MTUBATUBA TAXI RANK 22074422074400053411, KZNBRC00004511	410, KZNBRC00004510 PROVED TAXI RANK IN THABETHE STORE, ESIBHAYI,
	FROM TAXI RANK IN NKUNDUSI TO MTUBATUBA TAXI RANK FROM APP NKUNDUSI, JOIN ROAD D1992 TO APPROVED TAXI RANK IN MTUBATUB MFEKAYI, EMPANGENI, JOIN ROAD P380, TURN RIGHT TO JOIN N2 ROA P237, NQIMULANE, TURN RIGHT ON JOHN ROSS HIGHWAY, STRAIGHT RETURN.CK.	A, PASS NKUNDUSI, QAKWINI, D AND TURN LEFT ON ROAD
12.23	FROM TAXI RANK IN BHEKUZULU TO MTUBATUBA TAXI RANK.	
	FROM APPROVED TAXI RANK IN BHEKUZULU TO APPROVED TAXI RAN THABETHE STORE, ESIBHAYI, TURN LEFT ON ROAD P235 - VIA KWANIN STORE STAIGHT TO MTUBATUBA.	
12.24	HLUHLUWE DAM.	
	FROM APPROVED TAXI RANK IN HLUHLUWE DAM TO APPROVED TAXI I MVUTSHINI ON ROAD D856 VIA MVUTSHINI DEEP TANK, ETHEMPELINI, NIJIKIJELA, MPUKANE, GWABALANDA, DUTCH CHURCH, HLAZANE, THL MADANISHINI THEN JOIN ROAD P495 VIA OPHONDWENI, MGINIDI TEA F MSIZI LP SCHOOL THEN JOIN ROAD P235-1, GO STRAIGHT TO MTUBAT	KWAMTHOLO SCHOOL, JLASIBONE HIGH SCHOOL, ROOM, LINDOKUHLE STORE
12.25	FROM APPROVED TAXI RANK MONZI ON ROAD P397 TO APPROVED TA EGALOFINI, ESILENGENI, EMBANGWENI, E ONE AND JOIN ROAD P237A SAFCOL, 121 BATTALION, NORDAZE DIRECT AND RETURN.	
12.26	26. FROM APPROVED TAXI RANK IN MTUBATUBA TO APPROVED TAXI F	RANK IN KWA NGWANASE.
	FROM MTUBATUBA TAXI RANK STRAIGHT TO JOHN ROSS HIGHWAY JC STRAIGHT TO N2 ROAD PROCEED STRAIGHT IN N2 ROAD THEN TURN JOZINI PROCEED STRAIGHT ON N2 ROAD THEN TURN RIGHT ON ROAD SIKHEMELELE, PHELANDABA DIRECT TO MANGUZI TAXI RANK AND RE	RIGHT ON ROAD P522-1 VIA 9 P522-1 VIA BHAMBANANA,
12.27	27. FROM APPROVED TAXI RANK IN MTUBATUBA TO APPROVED TAXI F	RANK IN MBAZWANA.
	FROM MTUBATUBA TAXI RANK STRAIGHT TO JOHN ROSS HIGHWAY JC STRAIGHT TO N2 ROAD AND TURN RIGHT PROCEED STRAIGHT AND JC PROCEED TO JOIN ROAD P2-8 AND TURN LEFT THEN TURN RIGHT TO S STRAIGHT VIA LOWER MKHUZE AND PROCEED STRAIGHT TO P466-2 R MBAZWANE TAXI RANK AND RETURN.	DIN P453 VIA HLUHLUWE JOIN ROAD P466-1 PROCEED
12.28	NTAMU.	
	FROM APPROVED TAXI RANK IN NTAMU STORE TO APPROVED TAXI RAVIA NKONYANA SCHOOL, MASANGO, KWANTULI, ETHANDENI, EKWAKHON ROAD P235-1 THEN JOIN JOHN ROSS HIGHWAY DIRECT TO MTUBA	IENI SCHOOL AND TURN LEFT

	transport Department: Transport Province of KwaZulu-Natal	GAZETTE LGKZNG19-2017- AUG REGION: ALL
12.29	29. MTUBATUBA TAXI RANK TO MKHUZE TAXI RANK.	
	FROM APPROVED TAXI RANK IN MTUBATUBA TO APPROVED TAXI RANK ROSS HIGHWAY JOIN P237 ROAD AND JOIN P235-1 STRAIGHT TO N2 RC ROAD P234. PROCEED STRAIGHT TO MKHUZE TAXI RANK AND RETURN	DAD THEN TURN RIGHT ON THE
12.30	FROM APPROVED TAXI RANK IN PHAPHASI TO APPROVED TAXI RANK II ROAD VIA MYAKAZA, NKOMBOSE, BHOBOZA, CROSS N2 ROAD AND JOII RIVERVIEW ROAD AND TURN RIGHT TO JOIN INYATHI ROAD AND TURN JOHNROSS HIGHWAY AND GO STRAIGHT TO MTUBATUBA AND RETURN	N ROAD P237 TURN LEFT ON RIGHT AGAIN TO JOIN
12.31	31. FROM TAXI RANK IN BHEKAMANDLA TO TAXI RANK IN MTUBATUBA.	
	FROM APPROVED TAXI RANK IN BHEKAMANDLA TO APPROVED TAXI RAMDUNGANDLOVU, ZAMOKUHLE BAR, KWANQIMULANE, TURN RIGHT ON MANGENEHLATHINI, KWAMKHONO, GO STRAIGHT AND TURN LEFT TO MTUBATUBA TAXI RANK AND RETURN.	N2, VIA EMASUNDWINI,
12.32	32. FROM TAXI RANK IN SHIKISHELA TO MTUBATUBA TAXI RANK.	
	FROM APPROVED TAXI RANK IN SHIKISHELA TO APPROVED TAXI RANK STORE, TURN RIGHT ON N2 ROAD, PASS KWAMADABULI, SPHONGO, TU DIRECT TO MTUBATUBA TAXI RANK AND RETURN.	
12.33	33. FROM APPROVED TAXI RANK IN MAZALA TO APPROVED TAXI RANK	IN MTUBATUBA.
	FROM APPROVED TAXI RANK IN MAZALA TO APPROVED TAXI RANK IN M MARKET, JOIN N2 ROAD, TURN RIGHT, PASS EMASUNDWINI, MONDI ST NKODIBE INTERSECTION, JOIN ROAD P235/1 HEADING TO MTUBATUBA	RAIGHT, TURN LEFT AT
12.34	34. FROM APPROVED TAXI RANK IN OGENGELE TO APPROVED TAXI RA	NK IN MTUBATUBA.
	FROM APPROVED TAXI RANK IN OGENGELE TO APPROVED TAXI RANK ENKASENI, MDLETSHE, MGEZA, THANDANANI STORE, PHUMLANI, SOLO STORE, NDLAZI, JOIN ROAD P231/1, PROCEED STRAIGHT TO MTUBATU	MDONI, MTHETHWA, SIBHAYI

		transport Department: Transport Province of KwaZulu-Natal			GAZETTE LGKZNG19-2017- AUG REGION: ALL
1)	Application I	Number: APP0091301	2)	Gazette Number: LG	KZNG19-2017-AUG
3)	Applicant: TI ID NO. 52021 Association: DISTANCE A	15280080 MTUBATUBA TAXI OWNERS L&L	4)	Applicant Address: PO BOX 62 MTUBATUBA	
5)		ence Holder: NOT APPLICABLE	6)	3935 Existing Licence Hol NOT APPLICABLE	der Address:
7)	Type of appl	ication: NEW OPERATING LICENCE	8)	Operating Licence N	umber: NOTAVAILABLE
9)	Vehicle Type	: MINIBUS	10)	1 X 9 (SEATED) + 0 (S	STANDING)
11)	Region: UMK	KHANYAKUDE			
12.1	ΜΤυβατι	JBATO DURBAN.			
	1. FROM APPROVED TAXI RANK IN MTUBATUBA, TURN LEFT ON INYATHI ROAD, LEFT ON RIVERVIEW ROAD, TURN RIGHT ON P237 ROAD, JOIN N2 ROAD, TURN LEFT, STRAIGHT EMPANGENI, TURN RIGHT TO ROAD R102, PASS EMPANGENI, STANGER, TONGAAT, VERULAM (DROPPING OFF PASSENGERS CAN ONLY BE DONE) THAN JOIN M41 ROAD, PASS GATEWAY AND JOIN M4, PROCEED STRAIGHT TO DURBAN, TURN RIGHT ON ARGYLE STREET, TURN LEFT ON UMNGENI ROAD, PROCEED TO LEOPARD ROAD, TURN RIGHT TO ALICE STREET STRAIGHT TO UMNGENI, TURN LEFT, PROCEED TO UMNGENI ROAD, STRAIGHT TO DURBAN STATION AND RETURN NO IMMEDIATE PASSENGERS BETWEEN THE TWO POINTS.				PANGENI, TURN RIGHT G OFF PASSENGERS OCEED STRAIGHT TO PROCEED TO LEOPARD ROCEED TO UMNGENI
	RESTRIC	TIONS: NO PICKING UP ALONG THE ROUT	Ε.		
	ALTERNA	TIVE ROUTE.			
	FROM APPROVED TAXI RANK IN MTUBATUBA, TURN LEFT IN INYATHI ROAD, TURN LEFT ON RIVERVIEW ROAD, TURN RIGHT ON P237 ROAD, JOIN N2, PROCEED STRAIGHT ON FREEWAY, PASS MTHUNZINI TOLLGATE, MVOTI PLAZA, TURN LEFT ON M4 ROAD, PASS BALLITO, MHLANGA, LALUCIA STRAIGHT TO DURBAN, JOIN ARGYLE STREET, TURN LEFT UMNGENI ROAD, PROCEED LEOPARD ROAD, TURN RIGHT PROCEED TO WARWICK AVENUE, TURN RIGHT ALICE STREET, STRAIGHT TO UMNGENI ROAD, TURN LEFT, PROCEED ON UMNGENI ROAD, STRAIGHT TO DURBAN STATION AND RETURN.			ON FREEWAY, PASS MHLANGA, LALUCIA, ROCEED LEOPARD REET, STRAIGHT TO	
	ALTERNA	TIVE ROUTE.			
	FROM APPROVED TAXI RANK IN MTUBATUBA, TURN LEFT ON INYATHI ROAD, TURN LEFT ON RIVERVIEW, TURN RIGHT ON P237 ROAD, JOIN N2, TURN LEFT, PROCEED STRAIGHT PASS MTHUNZIN TOLLGATE, UMVOTI PLAZA, TONGATHI TOLLGATE PROCEED STRAIGHT, TURN LEFT ON ROAD R102, PROCEED STRAIGHT AND JOIN UMNGENI ROAD, TURN LEFT PROCEED AND UMNGENI ROAD, STRAIGHT TO DURBAN STATION AND RETURN.			AIGHT PASS MTHUNZINI I LEFT ON ROAD R102,	
	ONLY DR	OPPING OF PASSENGERS IS ALLOWED.			
12.2	RIVERVIE ROAD R1	PROVED TAXI RANK IN MTUBATUBA, TURI W ROAD, TURN RIGHT ON P237 ROAD, JO 02, PASS EMPANGENI, PASS GINGINDLOV TAXI RANK AND RETURN.	IN N2	BEFORE EMPANGEN	I, TURN RIGHT, JOIN
	RESTRIC	TION: ONLY DROPPING OF PASSENGERS	IS ALL	OWED.	
12.3	MTUBATU	JBA TO EMPANGENI.			
	RIVERVIE RIGHT TO	APPROVED TAXI RANK IN MTUBATUBA, TU EW ROAD, TURN RIGHT ON P237 ROAD, JO D JOIN ROAD R102, PROCEED STRAIGHT T RETURN BACK ON TURNER ROAD, TURN L	IN N2 O EM	TURN LEFT AND PRO PANGENI, TAKE TURN	DCEED STRAIGHT, TURN ER ROAD, STRAIGHT TO

		transport		GAZETTE
32		Department:		LGKZNG19-2017-
	SUM -	Transport Province of KwaZulu-Natal		AUG REGION: ALL
12.4	MTUBAT	JBA TO RICHARDSBAY.		
	TURN RIG	HT ON P237 ROAD, JOIN N2	BATUBA, TURN LEFT INYATHI ROAD, L , TURN LEFT, PROCEED STRAIGHT, TU PROCEED ON ROAD P517,CROSS N2,	RN RIGHT ON D249,
12.5	ΜΤυβάτι	JBA TO HLABISA.		
	TAXI RAN		BATUBA TO APPROVED TAXI RANK IN I ROSS HIGHWAY, TURN LEFT JOIN RC O HLABISA AND RETURN.	
12.6	MTUBAT	JBA TO NONGOMA.		
	MTUBATU ROAD P23	JBA TAXI RANK, JOIN INYATI 35/1, PASS HLABISA, NO PIC	BATUBA TO APPROVED TAXI RANK IN HI ROAD, TURN RIGHT ON RIVERVIEW KING UP ANDDROPPING OFF OF PASS D STRAIGHT TO NONGOMA TAXI RANI	ROAD, STRAIGHT TO JOIN SENGERS, PROCEED
12.7	7. MTUBA	TUBA TO HLUHLUWE.		
	MTUBATU RIVERVIE	JBA TAXI RANK, STRAIGHT 1 W ROAD, TURN RIGHT AND	BATUBA TO APPROVED TAXI RANK IN O JOHN ROSS HIGHWAY, JOIN ROAD PROCEED STRAIGHT JOINING N2 ROA IWE TAXI RANK AND RETURN.	P327, TURN LEFT JOINING
12.8	8. FROM I	WAMAZIBUKO TAXI RANK	O MTUBATUBA TAXI RANK.	
	ECHIBINI,		MAZIBUKO TO APPROVED TAXI RANK 235/1, AND PASS MPUKUNYONI, MADIE O MTUBATUBA TAXI RANK.	
12.9	FROM SC	MKHELE TAXI RANK TO MT	JBATUBA TAXI RANK.	
	STRAIGH MANYAM	T TO ROAD P235/1, PASS MO	IKHELE TO APPROVED TAXI RANK IN N GWAZENI SCHOOL, MGEZA, NKWALINI, AKHE BOTTLE STORE, MASUKU DIREC	MDOLOMBA, NINELA
12.10	FROM PH	IAPHASI TAXI RANK TO MTU	IBATUBA TAXI RANK.	
	STORE, D ESIGQOK STATION,	UTCH REFORM CHURCH, K WENI, NKOMBOSE, MNYAKA	PHASI TO APPROVED TAXI RANK IN M WASHANDU STORE, JOIN ROAD P484, AZI, MDUNGE BUTCHERY, EMNGAMAZI 7, TURN LEFT ON RIVERVIEW ROAD, T XI RANK AND RETURN.	VIA SWELIHLE STORE, NI, FOUR OF US SERVICE
	ALTERNA	TIVE ROUTE		
	ROAD VIA	MYAKAZA, NKOMBOSE, BH W ROAD AND TURN RIGHT	PHASI TO APPROVED TAXI RANK IN M OBOZA, CROSS N2 AND JOIN ROAD P2 TO JOIN INYATHI ROAD, AND TURN RIG GHT TO MTUBATUBA TAXI RANK AND	237 TURN LEFT ON GHT AGAIN TO JOIN
12.11	FROM TA	XI RANK IN RIVERVIEW TO N	/TUBATUBA TAXI RANK.	
			RVIEW TO APPROVED TAXI RANK IN M A PRIMARY SCHOOL, DIRECT TO MTUE	
12.12	FROM TA	XI RANK IN VULAMEHLO TO	MTUBATUBA TAXI RANK.	
			AMEHLO, PASS EMALANDA H.P.SCHOO ROAD P235, STRAIGHT TO MTUBATUB	

		transport Department: Transport Province of KwaZu	ulu-Natal			GAZETTE LGKZNG19-2017- AUG REGION: ALL
12.13	FROM TA	XI RANK IN KWAM	SANE TOWNSHIP	TO MTUBATUBA ⁻	TAXI RANK.	REGION: ALL
	FROM MT TURN RIC SUPERM	UBATUBA TAXI RA GHT ON ROAD P237	NK, TURN LEFT O ', TURN LEFT ON I	N INYATHI ROAD, N2 ROAD PASS FO	TURN LEFT ON DUR OF US, MK	VAMSANE TOWNSHIP I RIVERVIEW ROAD, THEN HONZA, EGUGULETHU ESTRICTION ON PICK UP
12.14	MTUBATU JOIN N2 F		JSI, QAKWINI, MFE EFT ON ROAD P23	EKAYI, EMPANGEI 7, NQIMULANE, T	NI, JOIN ROAD I	TAXI RANK IN P380, TURN RIGHT TO JOHN ROSS HIGHWAY,
12.15	ST LUCIA					
		37 STRAIGHT TO M				ATUBA GO STRAIGHT ON TE PASSENGERS TO BE
12.16	FROM MA	CHIBINI TO MTUBA	ATUBA TAXI RANK			
	PASS NK STRAIGH ESIGQOG	ONYANE H.P.SCHO T AND JOIN P235/1	OL, EMANDLENI S ROAD AND TURN TRAIGHT TO MTU	TORE, GUGULET RIGHT VIA BHED	HU STORE, ML/ ANGAYE, QUBL	JBATUBA, ROAD D857 AMULI L.P. SCHOOL, GO JKA, MGXANYINI, ROSS HIGHWAY, DIRECT
12.17	FROM TA	XI RANK IN GUNJAI	NENI TO MTUBATI	JBA TAXI RANK		
	MTSHEN KWAMAK P348 VIA ESHESHE KWAZON	EGEDENI ESIQIWIN EVENI, KWAXULU, K DI, EPHAYINDINI, K	NDLAMINI, KWAMB YAGUMBI, KWAMA NI, GUNJANENI H.F KWADINGA, KWAS WAQUBUKA, JOIN	UYISA, KWAMANG BHALANE, KWASH P.SCHOOL, KWAH HANGASE, KWAN I ROAD P235/1 PA	QELE, KWANKA 10ZI, KWAMAFE LUMIZINQ, EME IANQELE, KWAI SS EMGXANYIN	
12.18	FROM TA	XI RANK IN MANAN	DINI TO MTUBATU	JBA TAXI RANK		
	KWANDO EMATSHA	DA, MTHIYANE, VU	MASE, MNTAMBO JRN LEFT ON ROA	, KWILIZA, JOIN N AD P235/1, TURN L	2 ROAD, TURN EFT ON ROAD	P237 AND TURN RIGHT
12.19	FROM TA	XI RANK IN KWAMS	SHAYA TO MTUBA	TUBA TAXI RANK		
	MKHIZE, TRADING LEFT, STI	SAGM CHURCH, NE STORE, PASS BHC	DLOVU MAJAMISA DBOZA CROSS RO HT ON INYATHI RO	, MTHIYANE, ÉSIP ADS, GO STRAIG	HEKEPHEKENI HT JOINING RIV	DE, MPINGO, MDLETSHE, , GEZINHLINIZIYO /ERVIEW ROAD, TURN HWAY, STRAIGHT TO
12.20	MCHAKN D495 TUF MGUNDA	RN RIGHT PASS KW	AJUBISA STORE, Z AMAFULEKA CRO ATHI STORE, KWA	ENZELE, ETHAYI SS ROAD, MNGO NGQIMLANE MAF	NI, KWANDABAI MEZULU, MCHA	NDABA AND JOIN RAOD

	transport Department: Transport Province of KwaZulu-Natal	GAZETTE LGKZNG19-2017- AUG	
12.21	FROM TAXI RANK IN NTONDWENI TO MTUBATUBA TAXI RANK.	REGION: ALL	
	FROM APPROVED TAXI RANK NTONDWENI TO APPROVED TAXI RANK STORE ON ROAD D495, DUMA SCHOOL, MEYIWA, BUTHELEZI, HLAZAN HIGH SCHOOL, WOZA STORE, EMBONGOLWENI AND KOIN RAOD D191 STORE, NDIMANDE BRIDGE, SEBENZANATHI TEA ROOM, MANZAMNAN NDIMANDE BRIDGE, SEBENZANATHI TEA ROOM, MANZAMNANDI SCHO BHEKUMUSA CHURCH, QEDUMONA STORE, EZAGILENI, EMGANWINI RIVER STRAIGH TO JOIN N2 ROAD AND TURN RIGHT AT KWASQUMBE NKODIBE INTERSECTION TO JOIN ROAD P235/1DIRECT TO MTUBATUE	NE, SIKOTHINI STORE, NDIMANDE 13 TURN RIGHT PASS KHULEKANI NDI SCHOOL, KHULEKANI STORE , OOL, MBONGWENI SCHOOL, EMKHUHLWINI, CROSS IHLAZANE INTERSECTION THEN LEFT AT	
12.22	FROM MTUBATUBA TAXI RANK TO POINTS WITHIN THE PROVINCE OF PICKING UP OR SETTING DOWN OF PASSENGERS EN ROUTE. BHEKUZULU TAXI RANK - MTUBATUBA TAXI RANK, 22074422074400053 FROM TAXI RANK IN BHEKUZULU TO MTUBATUBA TAXI RANK FROM A BHEKUZULU TO APPROVED TAXI RANK IN MTUBATUBA, PASS ENKOS TURN LEFT ON ROAD P235 1 VIA KWANINELA MANYAMFU, THANDANA MTUBATUBA TAXI RANK AND RETURN NKUNDUSI TAXI RANK - MTUBATUBA TAXI RANK 22074422074400053411, KZNBRC00004511	3410, KZNBRC00004510 PPROVED TAXI RANK IN I, THABETHE STORE, ESIBHAYI,	
	FROM TAXI RANK IN NKUNDUSI TO MTUBATUBA TAXI RANK FROM API NKUNDUSI, JOIN ROAD D1992 TO APPROVED TAXI RANK IN MTUBATU MFEKAYI, EMPANGENI, JOIN ROAD P380, TURN RIGHT TO JOIN N2 RO. P237, NQIMULANE, TURN RIGHT ON JOHN ROSS HIGHWAY, STRAIGHT RETURN.CK.	BA, PASS NKUNDUSI, QAKWINI, AD AND TURN LEFT ON ROAD	
12.23	FROM TAXI RANK IN BHEKUZULU TO MTUBATUBA TAXI RANK. FROM APPROVED TAXI RANK IN BHEKUZULU TO APPROVED TAXI RANK IN MTUBA TUBA, PASS ENKOSI THABETHE STORE, ESIBHAYI, TURN LEFT ON ROAD P235 - VIA KWANINELA MANYAMFU,THANDANANI STORE STAIGHT TO MTUBATUBA.		
12.24	HLUHLUWE DAM. FROM APPROVED TAXI RANK IN HLUHLUWE DAM TO APPROVED TAXI MVUTSHINI ON ROAD D856 VIA MVUTSHINI DEEP TANK, ETHEMPELINI NIJIKIJELA, MPUKANE, GWABALANDA, DUTCH CHURCH, HLAZANE, TH MADANISHINI THEN JOIN ROAD P495 VIA OPHONDWENI, MGINIDI TEA MSIZI LP SCHOOL THEN JOIN ROAD P235-1, GO STRAIGHT TO MTUBA	I, KWAMTHOLO SCHOOL, IULASIBONE HIGH SCHOOL, ROOM, LINDOKUHLE STORE	
12.25	FROM APPROVED TAXI RANK MONZI ON ROAD P397 TO APPROVED TA EGALOFINI, ESILENGENI, EMBANGWENI, E ONE AND JOIN ROAD P237, SAFCOL, 121 BATTALION, NORDAZE DIRECT AND RETURN.		
12.26	26. FROM APPROVED TAXI RANK IN MTUBATUBA TO APPROVED TAXI FROM MTUBATUBA TAXI RANK STRAIGHT TO JOHN ROSS HIGHWAY J STRAIGHT TO N2 ROAD PROCEED STRAIGHT IN N2 ROAD THEN TURN JOZINI PROCEED STRAIGHT ON N2 ROAD THEN TURN RIGHT ON ROA SIKHEMELELE, PHELANDABA DIRECT TO MANGUZI TAXI RANK AND RI	OIN P237 ROAD AND JOIN P235 - 1 N RIGHT ON ROAD P522-1 VIA D P522-1 VIA BHAMBANANA,	
12.27	27. FROM APPROVED TAXI RANK IN MTUBATUBA TO APPROVED TAXI FROM MTUBATUBA TAXI RANK STRAIGHT TO JOHN ROSS HIGHWAY J STRAIGHT TO N2 ROAD AND TURN RIGHT PROCEED STRAIGHT AND J PROCEED TO JOIN ROAD P2-8 AND TURN LEFT THEN TURN RIGHT TO STRAIGHT VIA LOWER MKHUZE AND PROCEED STRAIGHT TO P466-2 I MBAZWANE TAXI RANK AND RETURN.	OIN P237 ROAD AND JOIN P 235-1 IOIN P453 VIA HLUHLUWE 9 JOIN ROAD P466-1 PROCEED	
12.28	NTAMU. FROM APPROVED TAXI RANK IN NTAMU STORE TO APPROVED TAXI F VIA NKONYANA SCHOOL, MASANGO, KWANTULI, ETHANDENI, EKWAK ON ROAD P235-1 THEN JOIN JOHN ROSS HIGHWAY DIRECT TO MTUB/	HENI SCHOOL AND TURN LEFT	

		transport Department: Transport Province of KwaZulu-Nat	al	GAZETTE LGKZNG19-2017- AUG REGION: ALL
12.29	29. MTUB	ATUBA TAXI RANK TO MK	HUZE TAXI RANK.	
	ROSS HIC	GHWAY JOIN P237 ROAD		RANK IN MKHUZE TURN INTO JOHN N2 ROAD THEN TURN RIGHT ON THE TURN
12.30	ROAD VIA	A MYAKAZA, NKOMBOSE, W ROAD AND TURN RIGH		
12.31	31. FROM	I TAXI RANK IN BHEKAMA	NDLA TO TAXI RANK IN MTUBAT	UBA.
	MDUNGA MANGEN	NDLOVU, ZAMOKUHLE BA EHLATHINI, KWAMKHONO	AR, KWANQIMULANE, TURN RIGI	AXI RANK IN MTUBATUBA, PASS HT ON N2, VIA EMASUNDWINI, T TO JOIN ROAD P235/1, HEADING TO
12.32	32. FROM	I TAXI RANK IN SHIKISHEI	A TO MTUBATUBA TAXI RANK.	
	STORE, T		, PASS KWAMADABULI, SPHONO	RANK IN MTUBATUBA, PASS SQUMBE GO, TURN LEFT TO JOIN ROAD P235/1,

		transport Department: Transport Province of KwaZulu-Natal			GAZETTE LGKZNG19-2017- AUG REGION: ALL
1)	Application N	Number: APP0091302	2)	Gazette Number: LG	KZNG19-2017-AUG
3)	ID NO. 73030	B MAKHANYA 25696080 ISIPINGO-DURBAN TAXI ASSOCIATION	4)	Applicant Address: NO 6 WADE ROAD AMANZIMTOTI DURBAN KWA-ZULU NATAL 4126	
5)	Existing Lice ID NO. NOT A	ence Holder: NOT APPLICABLE APPLICABLE	6)	Existing Licence Ho NOT APPLICABLE	lder Address:
7)	Type of appli	ication: NEW OPERATING LICENCE	8)	Operating Licence N	lumber: NOTAVAILABLE
9)	Vehicle Type	: MINIBUS	10)	1 X 15 (SEATED) + 0	(STANDING)
11)	Region: NING	GIZMU 1			
12.1	FROM ISI LEFT INTO PROSPEC SYDNEY I PROCEEL INTO ALIV MARKET PROSPEC	D TO DURBAN PINGO TAXI RANK ON ALEXANDER AVEN D THOMAS LANE. RIGHT INTO CHURCH L/ CTION ROAD (R102). LEFT INTO N2, LEFT I ROAD, INTO WARWICK AVENUE, RIGHT W D ALONG WEST STREET, LEFT INTO FIELD WAL STREET, LEFT INTO ORDINANCE RO/ ROAD: RANK 49- OFFLOAD.1.1. RETURN F ROAD PROCEED ON MARKET ROAD, PRO CTON ROAD (R102), LEFT INTO OLD MAIN TAXI RANK.1.2.	ANE, L NTO M (EST S) STRE AD, ST ROUTE (CEED	EFT INTO OLD MAIN F 4, LEFT INTO MOORE TREET TO THEATRE ET, RIGHT INTO COM RAIGHT INTO LEOPOI DURBAN TO ISIPINGO TO JOIN M4, LEFT N2	ROAD, RIGHT INTO E ROAD, RIGHT INTO LANE TAXI RANK (Z) OR IMERCIAL ROAD. LEFT LD STREET, PROCEED TC O FROM RANK 49 ON
	TAXI RAN LEFT INTO AROUND AVENUE,	ATE: FROM ISIPINGO TAXI RANK, ALEXAN K ON PROSPECTON ROAD OUTSIDE TOY O JOYNER ROAD, LEFT INTO THE EAST A AT SAPREF REFINERY GATES, AND PROO RIGHT INTO PROSPECTON ROAD, RIGHT AND RETURN ALONG THE SAME ROUTE	OTA M VENUE CEED (INTO	AIN GATE, PROCEED ROAD. RIGHT INTO F N REFINERY DRIVE. N2- AND PROCEED TO	ON PROSPECTON ROAD REFINERY DRIVE, TURN RIGHT INTO THE EAST D RANK 49 AS PER
	STREET,	ROUTE DURBAN TO ISIPINGO: FROM TAX LEFT INTO FIELD STREET, LEFT INTO LEC CEED AS PER 1.1 TO ISIPINGO TAXI RANK	POLD		

		transport Department: Transport Province of KwaZulu-Natal		GAZETTE LGKZNG19-2017- AUG REGION: ALL
1)	Application	Number: APP0091305	2)	Gazette Number: LGKZNG19-2017-AUG
3)	ID NO. 5206	HN MAKHANYA 055299083 1: DASSENHOEK TAXI ASSOCIATION	4)	Applicant Address: P.O. BOX 2077 KWADABEKA PINETOWN KWA-ZULU NATAL 3610
5)		ence Holder: NOT APPLICABLE APPLICABLE	6)	Existing Licence Holder Address: NOT APPLICABLE
7)	Type of app	lication: NEW OPERATING LICENCE	8)	Operating Licence Number: NOTAVAILABLE
9)	Vehicle Typ	e: MINIBUS	10)	1 X 15 (SEATED) + 0 (STANDING)
11)				
12.1	DASSEN	NHOEK TO PINETOWN VIA GERMANY.		
	FROM DASSENHOEK TAXI RANK TURN LEFT INTO MILKY WAY, PROCEED AND TURN LEFT INTO OLD RICHMOND ROAD M1 WHICH BECOMES RICHMOND ROAD THEN TURN LEFT INTO GLENUEGIE ROAD, TURN RIGHT INTO LAUTH AND THEN LEFT INTO CROMPTON STREET, TURN LEFT INTO SHEPSTONE ROAD, RIGHT INTO ESCOMBE ROAD AND LEFT INTO CHELSEA AVENUE AND LEFT INTO NEW GERMANY SHOPPING CENTRE. RETURN:			
	RIGHT IN AND TUP PINETO	NTO ESCOMBE ROAD, LEFT INTO SHEPSTO RN RIGHT INTO OLD MAIN ROAD THEN LEF	NE RO	RIGHT INTO CHELASEA AVENUE AND THEN DAD AND RIGHT INTO CROMPTON PROCEED D ANDERSON STREET TAXI RANK IN ECOME RICHMOND ROAD M1 THEN THE REST
12.2	RICHMO RAMP TO THEN RI	ASSENHOEK TAXI RANK INTO MILKY WAY, ND ROAD M1 WHICH BECOMES RICHMOND OWARDS DURBAN, PROCEED ALONG OLD I GHT INTO MARKET ROAD AND RIGHT AGAI SITY AVENUE RANK NO.98) ROAI	D, TURN RIGHT ONTO THE N3 FREE WAY H ROAD WHICH BECOMES ALICE STREET
	ROAD TI ALONG I	HEN INTO CANON GATE ROAD AND PROCE	ed on Ond f	ROAD M1 WHICH BECOMES OLD RICHMOND
12.3	DASSEN	IHOEK TO WESTMEAD VIA MARIANRIDGE, K	(TT, N	PA AND SURPRISE FARM.
	BECOME	DASSENHOEK TAXI RANK PROCEED ALON ES RICHMOND ROAD, TURN LEFT INTO SWA TO GILITS ROAD AND LEFT INTO WESTMEA	NFIEI	LD ROAD, LEFT INTO AUBREY ROAD THEN
				FIELD ROAD, RIGHT INTO RICHMOND ROAD, PROCEED TO DASSENHOEK.

			transport Department: Transport Province of KwaZulu-Natal		GAZETTE LGKZNG19-2017- AUG REGION: ALL
1)	Ар	plication N	Number: APP0091312	2)	Gazette Number: LGKZNG19-2017-AUG
3)	ĪD	NO. 53082	M SHANDU 225368085 DASSENHOEK TAXI ASSOCIATION	4)	Applicant Address: BUHLE STORE P O BOX 3599 DASSENHOEK KWA-ZULU NATAL 3610
5)	Ex ID	isting Lice NO. NOT A	ence Holder: NOT APPLICABLE APPLICABLE	6)	Existing Licence Holder Address: NOT APPLICABLE
7)	Ту	pe of appli	ication: NEW OPERATING LICENCE	8)	Operating Licence Number: NOTAVAILABLE
9)	Ve	hicle Type	: MINIBUS	10)	1 X 13 (SEATED) + 13 (STANDING)
11)					
12.1	2.1 DASSENHOEK TO PINETOWN VIA GERMANY.				
	FROM DASSENHOEK TAXI RANK TURN LEFT INTO MILKY WAY, PROCEED AND TURN LEFT INTO OLD RICHMOND ROAD M1 WHICH BECOMES RICHMOND ROAD THEN TURN LEFT INTO GLENUEGIE ROAD, TURN RIGHT INTO LAUTH AND THEN LEFT INTO CROMPTON STREET, TURN LEFT INTO SHEPSTONE ROAD, RIGHT INTO ESCOMBE ROAD AND LEFT INTO CHELSEA AVENUE AND LEFT INTO NEW GERMANY SHOPPING CENTRE. RETURN: FROM NEW GERMANY DROP OFF/PICK UP POINT TURN RIGHT INTO CHELASEA AVENUE AND THEN RIGHT INTO ESCOMBE ROAD, LEFT INTO SHEPSTONE ROAD AND RIGHT INTO CROMPTON PROCEED				
		AND TUR PINETOW	N RIGHT INTO OLD MAIN ROAD THEN LEF	T INT	
12.2	2				D, TURN RIGHT ONTO THE N3 FREE WAY H ROAD WHICH BECOMES ALICE STREET
		ROAD TH ALONG N	EN INTO CANON GATE ROAD AND PROCE	ed or Ond I	ROAD M1 WHICH BECOMES OLD RICHMOND
12.3	3	DASSENH	HOEK TO WESTMEAD VIA MARIANRIDGE, K	κττ, N	PA AND SURPRISE FARM.
		BECOME	DASSENHOEK TAXI RANK PROCEED ALON S RICHMOND ROAD, TURN LEFT INTO SWA O GILITS ROAD AND LEFT INTO WESTMEA	NFIE	LD ROAD, LEFT INTO AUBREY ROAD THEN
		-			FIELD ROAD, RIGHT INTO RICHMOND ROAD, PROCEED TO DASSENHOEK.

			transport Department: Transport Province of KwaZulu-Natal		GAZETTE LGKZNG19-2017- AUG REGION: ALL
1)	Ар	plication N	lumber: APP0091316	2)	Gazette Number: LGKZNG19-2017-AUG
3)	ĪD	NO. 77081	CD MBATHA 25441080 DUNDEE TRANSPORT ASSOCIATION	4)	Applicant Address: BOX 3374 BLOODRIVER DUNDEE KWAZULU-NATAL 3102
5)	5) Existing Licence Holder: NOT APPLICABLE ID NO. NOT APPLICABLE			6)	Existing Licence Holder Address: NOT APPLICABLE
7)	Ту	pe of appli	cation: NEW OPERATING LICENCE	8)	Operating Licence Number: NOTAVAILABLE
9)	Ve	hicle Type	: MINIBUS	10)	1 X 15 (SEATED) + 0 (STANDING)
11)		gion: UMZ			
12.1	.1 FROM DUNDEE TAXI RANK TURN RIGHT INTO SMITH STREET, PROCEED ALONG SMITH STREET, TURN RIGHT INTO VICTORIA STREET (R68), TURN RIGHT INTO HAJEE JAMAL STREET, PROCEED ALONG HAJEE JAMAL STREET, AND TURN RIGHT INTO PEACEVALE, OFFLOAD AND LOAD. PROCEED WITH HAJEE JAMAL STREET INTO FORESTDALE, OFFLOAD, LOAD. FROM FORESTDALE TURN RIGHT INTO COMMERCIAL STREET, PROCEED ALONG COMMERCIAL STREET STRAIGHT INTO WILSON STREET, PROCEED ALONG WILSON STREET, TURN RIGHT INTO VICTORIA STREET (R68), PROCEED ALONG VICTORIA STREET (R68), AND TURN LEFT INTO TAXI RANK.				
12.2		9.5. PEAC	EVALE / FORESTDALE.		
		LEFT INTO BROWNIN INTO UNIO PICK N PA	D VICTORIA STREET (R68), TURN LEFT INT IG STREET STRAIGHT INTO MPATI ROAD, DN STREET, PROCEED ALONG UNION STF	OBRO OFFLO REET, LONG	REET, PROCEED ALONG SMITH STREET, TURN OWNING STREET, AND PROCEED ALONG OAD, LOAD. FROM MPATI ROAD TURN RIGHT TURN LEFT INTO KARL LANDMAN STREET TO G KARL LANDMAN STREET, TURN LEFT INTO
12.3					
12.4		LEFT INTO VRYHEID, INTO R66 TO R34, F (R34), PRO WEIGHTM REVERSE	D VICTORIA STREET (R68), PROCEED ALO TURN RIGHT INTO VRYHEID BYPASS (R34 , AND PROCEED TO ULUNDI TAXI RANK, C OLLOW R34 TO MELMOTH, FOLLOW R34 T DCEED ALONG R34 TO EMPANGENI STRA IAN STREET TAXI RANK, OFFLOAD, LOAD	NG VI 4) PRO DFFLO TO NK IGHT I AND F	REET, PROCEED ALONG SMITH STREET, TURN ICTORIA STREET (R68), FOLLOW R68/R33 TO OCEED ALONG R34 TOWARDS ULUNDI (R34), DAD ONLY. FROM ULUNDI TAXI RANK RETURN WALENI, TURN LEFT TOWARDS EMPANGENI INTO MAIN ROAD, TURN RIGHT INTO RETURN ALONG THE FORWARD ROUTE IN REET. PROCEED ALONG SMITH STREET. TURN
12.4		RIGHT IN		-	NTO STRATHMORE, OFFLOAD, LOAD AND
12.5		PROCEEL CORPOR/	NDEE TAXI RANK TURN RIGHT INTO SMIT ALONG SMITH STREET, TURN RIGHT INT ATION STREET, PROCEED STRAIGHT INTO DRWARD ROUTE IN REVERSE.	O VIC	

	transport Department: Transport Province of KwaZulu-Natal	GAZETTE LGKZNG19-2017- AUG REGION: ALL
12.6	RIGHT INTO VICTORIA STREET (R68), PRO KARL LANDMAN STREET, PROCEED ALON PROCEED ALONG R621 TO HATTINGSPRU TURN RIGHT INTO N11, FOLLOW N11 TO N STREET), PROCEED ALONG ALLEN STREE	ITO SMITH STREET, PROCEED ALONG SMITH STREET, TURN CEED ALONG VICTORIA STREET (R68), TURN RIGHT INTO G KARL LANDMAN, FOLLOW R68 TURN RIGHT INTO R621 IT, FOLLOW R621 TO DANNHAUSER, FOLLOW R621 TO N11, EWCASTLE OFF RAMP, LEFT TO NEWCASTLE (ALLEN IT TURN LEFT INTO TERMINUS STREET, PROCEED ALONG WCASTLE TAXI RANK, OFFLOAD, LOAD AND RETURN ALONG
12.7	PROCEED ALONG SMITH STREET, TURN F VICTORIA STREET, LEFT INTO WILSON ST TO HELPMEKAAR, FOLLOW R33 TO POME	ROM DUNDEE TAXI RANK TURN RIGHT INTO SMITH STREET, RIGHT INTO VICTORIA STREET (R68), PROCEED ALONG REET (R33), PROCEED ALONG WILSON STREET, FOLLOW R33 ROY, TURN INTO SHEPSTONE STREET, PROCEED ALONG DMEROY TAXI RANK AND RETURN ALONG THE FORWARD
12.8	ALONG SMITH STREET, TURN RIGHT INTO STREET (R68), TURN INTO KARL LANDMAN TURN RIGHT INTO R621, PROCEED ALONG ACROSS THE BRIDGE INTO DANNHAUSER	AXI RANK TURN RIGHT INTO SMITH STREET, PROCEED VICTORIA STREET (R68), PROCEED ALONG VICTORIA I, PROCEED ALONG KARL LANDMAN STREET, FOLLOW R68 6 R621 TO HATTINGSPRUIT, FOLLOW R621 TO DANNHAUSER, , TURN LEFT INTO MAIN STREET (R204) AND PROCEED TO RETURN ALONG THE FORWARD ROUTE IN REVERSE.
12.9	RIGHT INTO VICTORIA STREET (R68), PRO TURN RIGHT INTO R68 FOLLOW R68 TO NO	NTO SMITH STREET, PROCEED ALONG SMITH STREET, TURN CEED ALONG VICTORIA STREET (R68), FOLLOW R68/R33, QUTHU, TURN RIGHT AT NQUTHU (R68), RIGHT INTO P50/3, I RANK, OFFLOAD, LOAD, AND RETURN ALONG THE
12.10	ALONG SMITH STREET, TURN RIGHT INTO STREET (R68), TURN RIGHT INTO KARL LA TURN LEFT INTO R614, PROCEED ALONG LEFT INTO N11, FOLLOW N11 TO LADYSMI PROCEED ALONG NEWCASTLE ROAD, TU TURN RIGHT INTO ILLING STREET TAXI RA TURN RIGHT INTO ALFRED STREET, TURN CROWSHAW ROAD, STRAIGHT INTO LYEL	TAXI RANK TURN RIGHT INTO SMITH STREET, PROCEED VICTORIA STREET (R68), PROCEED ALONG VICTORIA NDMAN STREET, PROCEED ALONG KARL LANDMAN STREET, R614, TURN LEFT INTO R602, PROCEED ALONG R602, TURN TH, PROCEED ALONG N11 STRAIGHT TO NEWCASTLE ROAD, RN LEFT INTO WILLIS STREET, PROCEED WILLIS STREET, NK, OFFLOAD ONLY. PROCEED ALONG ILLING STREET, LEFT INTO CROWSHAW ROAD, PROCEED ALONG L ROAD, PROCEED ALONG LYELL ROAD, AND TURN LEFT OAD AND RETURN ALONG THE FORWARD ROUTE IN
12.11	RIGHT INTO VICTORIA STREET (R68), PRO KARL LANDMAN STREET, PROCEED ALON R614, TURN LEFT INTO R602, FOLLOW R60 R602 TO ELANDSLAAGTE, PROCEED ALON TURN LEFT INTO P32, TURN RIGHT INTO F BYPASSING COLENSO, TURN LEFT INTO F WITH N3 TO PIETERMARITZBURG, TURN F STREET, TURN LEFT INTO MASUKWANA (E STREET, TURN LEFT INTO MASUKWANA (E STREET), TURN RIGHT INTO BOSHOFF ST INTO PINE STREET TO CHURCH STREET T NEW GREYTOWN ROAD LEFT INTO BHAMI INTO MASUKWANA (EAST STREET), RIGHT STREET, LEFT INTO PIET- MARITZ STREET NO1 (CHURCH / PINE) (KPC0031), AND RET RIGHT INTO BERG STREET, RIGHT INTO E	ITO SMITH STREET, PROCEED ALONG SMITH STREET, TURN CEED ALONG VICTORIA STREET (R68), TURN RIGHT INTO G KARL LANDMAN, TURN LEFT INTO R614, PROCEED ALONG 2 TO WASBANK, FOLLOW R602 TO WESSESNEK, FOLLOW IG R602, TURN LEFT INTO N11, FOLLOW N11 TO LADYSMITH, 325, PROCEED TO P544, PROCEED TO COLENSO, 2103, PROCEED TO FRERE, TURN LEFT INTO N3, PROCEED 10GHT AT BHAMBATHA (GREYTOWN ROAD) INTO CHURCH EAST STREET), TURN RIGHT INTO JABU NDLOVU (LOOP REET, TURN LEFT INTO PIET-MARITZ STREET, TURN LEFT TERMINAL NO1 (CHURCH/ PINE) (KPC0031). 3ATHA (GREYTOWN ROAD) INTO CHURCH STREET, LEFT TINTO JABU NDLOVU (LOOP) STREET, RIGHT INTO BOSHOFF 7, LEFT INTO PINE STREET, TO CHURCH STREET TERMINAL 'URN INTO CHURCH STREET, LEFT INTO WEST STREET, AST STREET, LEFT INTO CHURCH STREET BECOMING OLD THE REMAINDER OF THE FORWARD ROUTE IN REVERSE.

AN SISTIKUNE SUCH

transport
Department:

Transport Province of KwaZulu-Natal



12.12 DUNDEE TO JOHANNESBURG:

12.12	DUNDEE TO JOHANNESBURG:
	ALTERNATIVE ROUTE 1: FROM DUNDEE TAXI RANK TURN PROCEED AS PER ROUTE ABOVE UP TO N3 AT HEIDELBERG, FOLLOW N3 TO JOHANNESBURG, TURN RIGHT INTO M2, PROCEED WITH M2
	OFFRAMP INTO SIEMERT ROAD (M31), PROCEED WITH SIEMERT ROAD, INTO END STREET, PROCEED
	WITH END STREET OFFRAMP INTO ANDERSON STREET, PROCEED WITH ANDERSON STREET, TURN
	RIGHT INTO NUGGET STREET, TURN LEFT INTO COMMISSIONER STREET (R24), TURN RIGHT INTO
	RISSIK STREET (M9), TURN RIGHT INTO DE VILLIERS STREET, TURN LEFT INTO WANDERERS STREET, TURN LEFT INTO NOORD STREET (JOHANNESBURG RAILWAY TAXI RANK), OFFLOAD, LOAD AND
	RETURN ALONG THE FORWARD ROUTE IN REVERSE.
	ALTERNATIVE ROUTE 2: FROM DUNDEE TAXI RANK PROCEED AS PER ROUTE ABOVE UP TO N3 AT
	HEIDELBERG. AT HEIDELBERG TURN RIGHT INTO N3 TOWARDS JOHANNESBURG, FOLLOW N3 TO
	JOHANNESBURG, TURN RIGHT INTO M2 , PROCEED WITH M2 OFFRAMP INTO SIEMERT ROAD (M31), PROCEED WITH SIEMERT ROAD, INTO END STREET, INTO ANDERSON STREET, TURN RIGHT INTO
	NUGGET STREET, TURN RIGHT INTO COMMISSIONER STREET (R24), TURN RIGHT INTO RISSIK STREET
	(M9), TURN RIGHT INTO DE VILLIERS STREET, TURN LEFT WANDERERS STREET, TURN LEFT INTO
	NOORD STREET (JOHANNESBURG RAILWAY STATION TAXI RANK), OFFLOAD, LOAD AND RETURN
	ALONG FORWARD ROUTE REVERSE.
12.13	DUNDEE TO GERMISTON ALTERNATIVE 1 FROM DUNDEE TAXI RANK TURN RIGHT INTO SMITH STREET, PROCEED ALONG SMITH STREET, TURN RIGHT INTO VICTORIA STREET (R68), PROCEED ALONG
	VICTORIA STREET (R68), TURN RIGHT INTO KARL LANDMAN STREET (R66), PROCEED ALONG KARL
	LANDMAN STREET (R68), FOLLOW R68, TURN RIGHT INTO R621, FOLLOW TO N11 TO HATTINGSPRUIT,
	FOLLOW R621 TO DANNHAUSER, FOLLOW R621 TO N11, TURN RIGHT INTO N11, FOLLOW N11 TO
	NEWCASTLE, PROCEED THOUGH NEWCASTLE TURN LEFT INTO R34 TOWARD (MEMEL), PROCEED
	ALONG R34 TO MEMEL, FOLLOW R34 TO VREDE, FOLLOW R34 TO CORNELIA (R103), FOLLOW R103, FOLLOW R103 TO VILLIERS, PROCEED ALONG R103 AND TURN RIGHT INTO N3, FOLLOW N3 TO
	HEIDELBERG, PROCEED AND ALONG N3 TO VOSLOORUS, PROCEED WITH N3 OFF RAMP INTO BARRY
	MARAIS ROAD (R21/MET43), PROCEED TO BOKSBURG/VOSLOORUS TAXI RANK PROCEED ALONG
	BARRY MARAIS ROAD (R21/MET 43) ON RAMP, INTO N3, PROCEED WITH N3, TO N17 OFF RAMP INTO
	OLIVIER ROAD (M53), PROCEED WITH M53 TO GERMISTON RAILWAY STATION TAXI RANK, OFFLOAD, LOAD AND RETURN ALONG THE FORWARD ROUTE IN REVERSE.
	ALTERNATIVE FROM DUNDEE TAXI RANK PROCEED AS PER ROUTE 14.1 ABOVE UP TO NEWCASTLE.
	BYPASS NEWCASTLE AND PROCEED ALONG N11 TO VOLKSRUS INTO LAINGSNEK STREET, PROCEED ALONG LAINGSNEK STREET, TURN LEFT INTO JOUBERT STREET, PROCEED ALONG JOUBERT STREET,
	TURN RIGHT INTO DAN PIENAAR STREET (R543), PROCEED ALONG DAN PIENAAR STREET, TURN
	RIGHT INTO R23, FOLLOW R23 TO STANDERTON (BOTHA STREET), PROCEED ALONG BOTHA STREET,
	TURN LEFT INTO LOMBAARD STREET, PROCEED ALONG LOMBAARD STREET, TURN LEFT INTO KROG
	STREET, PROCEED ALONG KROG STREET, EXIT STANDERTON ON R23, FOLLOW R23 PAST GREYLINGSTAD, FOLLOW R23 PAST BALFOUR, FOLLOW R23 TO HEIDELBERG, AT HEIDELBERG TURN
	RIGHT INTO N3 TOWARDS JOHANNESBURG, FOLLOW N3 TO VOSLOORUS, PROCEED WITH N3 OFF
	RAMP INTO BARRY MARAIS ROAD (R21/MET43), PROCEED TO BOKSBURG/VOKSLOORUS TAXI RANK,
	PROCEED ALONG BARRY MARAIS ROAD (R21/MET 43), ONRAMP INTO N3, PROCEED WITH N3 TO N17
	INTERCHANGE, PROCEED WITH N3 RIGHT TO GERMISTON (N17 EAST), PROCEED WITH N17 OFF RAMP INTO OLIVIER ROAD (M53), PROCEED WITH M53 TO GERMISTON RAILWAY STATION TAXI RANK.
	OFFLOAD, LOAD AND RETURN ALONG THE FORWARD ROUTE IN REVERSE.
12.14	ALTERANTIVE 1
	FROM DUNDEE TAXI RANK TURN RIGHT INTO SMITH STREET, PROCEED ALONG SMITH STREET, TURN
	RIGHT INTO VICTORIA STREET (R68), PROCEED ALONG VICTORIA STREET (R68), TURN RIGHT INTO
	KARL LANDMAN STREET, PROCEED ALONG KARL LANDMAN STREET, FOLLOW R68 TURN RIGHT INTO R621 PROCEED ALONG R621 TO HATTINGSPRUIT, FOLLOW R621 TO DANNHAUSER, FOLLOW R621,
	TURN RIGHT INTO P38, PROCEED ALONG P38 TO ANNIEVILLE, KWAMDAKANE TAXI RANK, OFFLOAD,
	LOAD AND RETURN ALONG THE FORWARD ROUTE IN REVERSE.
	CONDITIONS: NO PICK UP ALLOWED AT ANNIVILLE AS PER THE INSTRUCTION OF DUNDEE TAXI
	ASSOCIATION.
	ALTERNATIVE 2
	FROM DUNDEE TAXI RANK TURN RIGHT INTO SMITH STREET, PROCEED ALONG SMITH STREET, TURN RIGHT INTO VICTORIA STREET (R68), PROCEED ALONG VICTORIA STREET (R68), TURN LEFT INTO
	BROWNING STREET, PROCEED ALONG BROWNING STREET, TURN RIGHT INTO UNION STREET,
	PROCEED ALONG UNION STREET, TURN LEFT INTO ARGYLL STREET, PROCEED ALONG ARGYLL
	STREET TO P272 FOLLOW P272 TO ANNIEVILLE, KWAMDAKANE TAXI RANK, OFFLOAD, LOAD AND
1	RETURN ALONG FORWARD ROUTE IN REVERSE.



transport
Department:

Transport Province of KwaZulu-Natal

GAZETTE LGKZNG19-2017-AUG

REGION: ALL

12.15 2. DUNDEE TO RORKE DRIFT (VIA BON DOU/DE WAAL).

FROM DUNDEE TAXI RANK TURN RIGHT INTO SMITH STREET, PROCEED ALONG SMITH STREET, TURN RIGHT INTO VICTORIA STREET (R68), PROCEED ALONG VICTORIA STREET (R68), TURN LEFT INTO WILSON STREET (R33), PROCEED ALONG WILSON STREET, FOLLOW R33, TURN LEFT INTO P190 (VIA BON DOU) PROCEED ALONG P190 TO RORKE DRIFT, SHIYANE MISSION, OFF LOAD, LOAD AND RETURN ALONG THE FORWARD ROUTE IN REVERSAL.

3. DUNDEE - POMEROY (VIA HELPMEKAAR).

FROM DUNDEE TAXI RANK TURN RIGHT INTO SMITH STREET, PROCEED ALONG SMITH STREET, TURN RIGHT INTO VICTORIA STREET (R68), PROCEED ALONG VICTORIA STREET, LEFT INTO WILSON STREET (R33), PROCEED ALONG WILSON STREET, FOLLOW R33 TO HELPMEKAAR, FOLLOW R33 TO POMEROY, TURN INTO SHEPSTONE STREET, PROCEED ALONG SHEPSTONE STREET, TURN LEFT INTO POMEROY TAXI RANK AND RETURN ALONG THE FORWARD ROUTE IN REVERSE.

			transport Department: Transport Province of KwaZulu-Natal			GAZETTE LGKZNG19-2017- AUG REGION: ALL	
1)	Ap	plication N	Number: APP0091321	2)	Gazette Number: LG		
3)	Ap ID	plicant: N NO . 50010	MAGAGULA	4)	Applicant Address: PO BOX 1548 VRYHEID		
					3100		
5)			ence Holder: NOT APPLICABLE APPLICABLE	6)	Existing Licence Hol NOT APPLICABLE	der Address:	
7)	Ту	pe of appli	ication: NEW OPERATING LICENCE	8)	Operating Licence N	umber: NOTAVAILABLE	
9)	Ve	hicle Type	: MINIBUS	10)	1 X 15 (SEATED) + 0	(STANDING)	
11)	Re	gion: ZUL	ULAND				
12.1		FROM VR JOIN P34/ AND RETI CONDITIC	DN: UP OR SETTING DOWN OF PASSENGERS	TURN	LEFT INTO D349 TO Z	UNGWINI TAXI RANK	
12.2		BHEKUZU	JLU TAXI RANK TO VRYHEID.				
	FROM BHEKUZULU TAXI RANK INTO R69 AND TURN RIGHT INTO STRETCH CRESCENT CONTINUE WIT THE SAME ROAD AND JOIN CHURCH STREET, AND TURN RIGHT INTO VRYHEID PLAZA TAXI RANK DIRECT AND RETURN, TURN RIGHT INTO CHURCH STREET, CONTINUE WITH THE SAME ROAD TURN LEFT INTO WEST STREET, CONTINUE WITH THE SAME ROAD AND TURN LEFT INTO SOUTH STREET, CONTINUE WITH THE SAME ROAD AND TURN RIGHT INTO STRETCH CRESCENT AND TURN INTO BHEKUZULU TAXI RANK DIRECT AND RETURN.						
12.3		VRYHEID	PLAZA TAXI RANK TO LAKE SIDE.				
		FROM VRYHEID PLAZA TAXI RANK TURN RIGHT INTO CHURCH STREET CONTINUE WITH THE SAME ROAD TURN LEFT INTO WEST STREET, CONTINUE WITH THE SAME ROAD AND TURN INTO SOUTH STREET, CONTINUE WITH THE SAME ROAD TURN RIGHT INTO EAST STREET, CONTINUE AND JOIN R34 TURN RIGHT INTO LAKE SIDE PARK TURN LEFT INTO SECOND STREET AND COME BACK TO R43 AND TURN RIGHT INTO STRECT CRESCENT CONTINUE WITH THE SAME ROAD AND TURN RIGHT INTO VRYHEID PALZA.					

			transport		GAZETTE
Q			Department:		LGKZNG19-2017-
4	ALCONOLUS .		Transport Province of KwaZulu-Natal		AUG
	_				REGION: ALL
1)	-	-	Number: APP0091323	2)	Gazette Number: LGKZNG19-2017-AUG
3)	Ю	NO. 67061	F PHUNGULA 00579081 DASSENHOEK TAXI ASSOCIATION	4)	Applicant Address: P.O.BOX 11115 MARIANHILL KWAZULU NATAL
5)	Exi ID	isting Lice NO. NOT A	nce Holder: NOT APPLICABLE APPLICABLE	6)	3601 Existing Licence Holder Address: NOT APPLICABLE
7)	Ту	pe of appli	cation: NEW OPERATING LICENCE	8)	Operating Licence Number: NOTAVAILABLE
9)	Ve	hicle Type	: MINIBUS	10)	1 X 14 (SEATED) + 0 (STANDING)
11)	Re	gion: DUR	BAN WEST		
12.1			ASSENHOEK TO POINT WITHIN PROVINCE ENGERS EN ROUTE.	OF KZ	ZN ONLY.NO PICKING UP OR SETTING DOWN
12.2		DASSENH	IOEK TO WESTMEAD VIA MARIANRIDGE, K	KTT, N	PA AND SURPRISE FARM.
	FROM: DASSENHOEK TAXI RANK PROCEED ALONG MULKY AND TURN LEFT INTO M1 WHICH BECOMES RICHMOND ROAD, TURN LEFT INTO SWANFIELD ROAD, LEFT INTO AUBREY ROAD THEN LEFT INTO GILITS ROAD AND LEFT INTO WESTMEAD TAXI STOP. RETURN. FROM: WESTMEAD TAXI STOP TURN RIGHT INTO SWANFIELD ROAD, RIGHT INTO RICHMOND ROAD WHICH BECOMES M1, TURN RIGHT INTO MILKY WAY AND PROCEED TO DASSENHOEK.				
12.3		RICHMON RAMP TO' THEN RIG UNIVERSI FROM RA ROAD THI ALONG N	ID ROAD M1 WHICH BECOMES RICHMOND WARDS DURBAN, PROCEED ALONG OLD I GHT INTO MARKET ROAD AND RIGHT AGAI ITY AVENUE RANK NO.98 NK NO.98 UNIVERSITY AVENUE TURN RIG EN INTO CANON GATE ROAD AND PROCE) ROAI DUTCI N INT(HT IN ED ON OND I	H ROAD WHICH BECOMES ALICE STREET D SERVICE ROAD THEN PROCEED TO TO LANCERS ROAD AND RIGHT INTO ALIWAL NTO THE N3 FREE WAY RAMP, PROCEED ROAD M1 WHICH BECOMES OLD RICHMOND
12.4		FROM DA RICHMON TURN RIG ROAD, RIG GERMAN RETURN: FROM NE	ID ROAD M1 WHICH BECOMES RICHMOND GHT INTO LAUTH AND THEN LEFT INTO CR GHT INTO ESCOMBE ROAD AND LEFT INTO Y SHOPPING CENTRE. W GERMANY DROP OFF/PICK UP POINT T	0 ROAI OMPT O CHE	WAY, PROCEED AND TURN LEFT INTO OLD D THEN TURN LEFT INTO GLENUEGIE ROAD, ON STREET, TURN LEFT INTO SHEPSTONE ELSEA AVENUE AND LEFT INTO NEW RIGHT INTO CHELASEA AVENUE AND THEN DAD AND RIGHT INTO CROMPTON PROCEED
		AND TURI PINETOW	N RIGHT INTO OLD MAIN ROAD THEN LEF	Τ ΙΝΤΟ	

		transport Department: Transport Province of KwaZulu-Natal		GAZETTE LGKZNG19-2017- AUG REGION: ALL		
1)	Application I	Number: APP0091326	2)	Gazette Number: LGKZNG19-2017-AUG		
	ID NO. 42010	N MDLALOSE 010420081 VRYHEID TAXI ASSOCIATION	4)	Applicant Address: P O BOX 9852 VRYHEID KWA-ZULU NATAL 3100		
5)	Existing Lice ID NO. NOT A	ence Holder: NOT APPLICABLE APPLICABLE	6)	Existing Licence Holder Address: NOT APPLICABLE		
7)	Type of appl	ication: NEW OPERATING LICENCE	8)	Operating Licence Number: NOTAVAILABLE		
9)	Vehicle Type	: MINIBUS	10)	1 X 15 (SEATED) + 0 (STANDING)		
11)	Region: ZUL	ULAND				
12.1	VRYHEID	PLAZA TAXI RANK TO LAKE SIDE.				
	FROM VRYHEID PLAZA TAXI RANK TURN RIGHT INTO CHURCH STREET CONTINUE WITH THE SAME ROAD TURN LEFT INTO WEST STREET, CONTINUE WITH THE SAME ROAD AND TURN INTO SOUTH STREET, CONTINUE WITH THE SAME ROAD TURN RIGHT INTO EAST STREET, CONTINUE AND JOIN R34 TURN RIGHT INTO LAKE SIDE PARK TURN LEFT INTO SECOND STREET AND COME BACK TO R43 AND TURN RIGHT INTO STRECT CRESCENT CONTINUE WITH THE SAME ROAD AND TURN RIGHT INTO VRYHEID PALZA.					
12.2	BHEKUZU	JLU TAXI RANK TO VRYHEID.				
	FROM BHEKUZULU TAXI RANK INTO R69 AND TURN RIGHT INTO STRETCH CRESCENT CONTINUE WITH THE SAME ROAD AND JOIN CHURCH STREET, AND TURN RIGHT INTO VRYHEID PLAZA TAXI RANK DIRECT AND RETURN, TURN RIGHT INTO CHURCH STREET, CONTINUE WITH THE SAME ROAD TURN LEFT INTO WEST STREET, CONTINUE WITH THE SAME ROAD AND TURN LEFT INTO SOUTH STREET, CONTINUE WITH THE SAME ROAD AND TURN RIGHT INTO STRETCH CRESCENT AND TURN INTO BHEKUZULU TAXI RANK DIRECT AND RETURN.					
12.3	FROM VR) PLAZA TO HLOBANE. YHEID PLAZA TAXI RANK INTO STRETCH (TO P49 AND PROCEED TO HLOBANE TAXI		CENT ROAD, TURN LEFT INTO R69 AND TURN		

Department: Transport LGKZNG19-20 AUG Province of KwaZulu-Natal REGION: ALL 1) Application Number: APP0091328 2) Gazette Number: LGKZNG19-2017-A 3) Applicant: CA NGUBANE ID NO. 7101170345085 Association: DURBAN & DISTRICT TAXI ASSOCIATION 4) Applicant Address: 26975 IMPOLA MILKY DASSENHOEK 3610 5) Existing Licence Holder: NOT APPLICABLE ID NO. NOT APPLICABLE 6) Existing Licence Holder Address: NOT APPLICABLE			transport		GAZETTE
Province of KwaZulu-Natal REGION: ALL 11 Applicanti CA NGUBANE 2) Gazette Number: LGKZNG19-2017-A 31 Applicant: CA NGUBANE 4) Applicant Address: 11 D NO. 7101170345085 26975 IMPOLA MILKY Association: DURBAN & DISTRICT TAXI ASSOCIATION DASSENHOEK 50 Existing Licence Holder: NOT APPLICABLE 6) 15 Existing Licence Holder: NOT APPLICABLE 6) 16 Existing Licence Holder: NOT APPLICABLE 6) 17 Type of application: NEW OPERATING LICENCE 8) Operating Licence Number: NOTAV 9) Vehicle Type: MINIBUS TAXI 10) 1 X 9-16 (SEATED) + 0 (STANDING) 111 Region: DURBAN CENTRAL 10) 1 X 9-16 (SEATED) + 0 (STANDING) 12.1 DASSENHOEK TAXI RANK TURN LEFT INTO MILKY WAY, PROCEED AND TURN LEFT INTO SHEP ROAD, RIGHT INTO EXOMPE ROAD AND LEFT INTO COMPETON STREET, TURN LEFT INTO SHEP ROAD, RIGHT INTO ESCOMBE ROAD AND LEFT INTO COMPETON STREET, TURN LEFT INTO SHEP ROAD, RIGHT INTO CLOUB MAIN ROAD THEN LEFT INTO CHELASEA AVENUE AND ERTINON PARAMANY SHOPPING CENTRE. RETURN: FROM NEW GERMANY DROP OFF/PICK UP POINT TURN RIGHT INTO CHELASEA AVENUE AND MICH BECOME RICHMOND ROAD M1 THEN TIS THE SAME AS FORWARD ROUTE. 12.2 FROM NEW GERMANY DROP OFF/PICK UP POINT TURN RIGHT INTO			Department:		LGKZNG19-2017-
 Applicant: CA NGUBANE Motion 201170345085 Association: DURBAN & DISTRICT TAXI ASSOCIATION Existing Licence Holder: NOT APPLICABLE Existing Licence Holder: NOT APPLICABLE Existing Licence Holder: NOT APPLICABLE D NO. NOT APPLICABLE Type of application: NEW OPERATING LICENCE Operating Licence Number: NOTAV Vehicle Type: MINIBUS TAXI 10) 1 X 9-16 (SEATED) + 0 (STANDING) Region: DURBAN CENTRAL TROM DASSENHOEK TO PINETOWN VIA GERMANY. FROM DASSENHOEK TO PINETOWN VIA GERMANY. FROM DASSENHOEK TO PINETOWN VIA GERMANY. FROM DASSENHOEK TAXI RANK TURN LEFT INTO MILKY WAY, PROCEED AND TURN LEFT INTO GLENUEGI TURN RIGHT INTO LAUTH AND THEN LEFT INTO CROMPTON STREET, TURN LEFT INTO SHEPSTONE ROAD, RIGHT INTO ESCOMBE ROAD AND LEFT INTO CHELSEA AVENUE AND LEFT INTO NEW GERMANY SHOPPING CENTRE. RETURN: FROM NEW GERMANY DROP OFF/PICK UP POINT TURN RIGHT INTO CHELASEA AVENUE AND LEFT INTO SHEPSTONE ROAD AND RIGHT INTO COMPTON PINETOWN, TURN LEFT INTO OLD MAIN ROAD THEN LEFT INTO ANDERSON STREET TAXI RANK INTO MULKY WAY, PROCEED STRAIGHT AND TURN LEFT INTO SHEPSTONE ROAD AND RIGHT INTO COMPTON PINETOWN, TURN LEFT INTO OLD MAIN ROAD THEN LEFT INTO ANDERSON STREET TAXI RANK IN PINETOWN, TURN LEFT INTO OLD MAIN ROAD THEN LEFT INTO ANDERSON STREET TAXI RANK IN PINETOWN, TURN LEFT INTO OLD MAIN ROAD THEN LEFT INTO ANDERSON STREET TAXI RANK INTO MULKY WAY, PROCEED STRAIGHT AND TURN LEFT INTO THE NEGHTINTO THE NA FREE RAMP TOWARDS DURBAN, PROCEED AND RIGHT INTO LANCERS ROAD AND RIGHT INTO CANON GATE ROAD AND RIGHT INTO LANCERS ROAD AND RIGHT INTO ROAD THEN INTO CANON GATE ROAD AND PROCEED ONTO THE N3 FREE WAY RAMP, PROCEAD AND RIGHT INTO LANCERS ROAD AND RIGHT INTO ROAD THEN INTO CANON GATE ROAD AND PROCEED ONTO THE N3 FREE WAY RAMP, PROCEAD AND TURN LEFT INTO INCHMOND ROAD THEN PROCEAD THEN INTO CANON GATE ROAD AND PROCEED ONTO THE N3 FREE WAY RAMP, PROCEAD AND PROCEED ONTO THE	A RESIDENCE	E SUIL			
ID NO. 7101170345085 26975 IMPOLA MILKY Association: DURBAN & DISTRICT TAXI ASSOCIATION DASSENHOEK 3610 5) Existing Licence Holder: NOT APPLICABLE 6) Existing Licence Holder: NOT APPLICABLE 6) Existing Licence Holder Address: NOT APPLICABLE 7) Type of application: NEW OPERATING LICENCE 8) Operating Licence Number: NOTAV. 9) Vehicle Type: MINIBUS TAXI 10) 1 X 9-16 (SEATED) + 0 (STANDING) 11) Region: DURBAN CENTRAL 10) 1 X 9-16 (SEATED) + 0 (STANDING) 12.1 DASSENHOEK TO PINETOWN VIA GERMANY. FROM DASSENHOEK TAXI RANK TURN LEFT INTO MILKY WAY, PROCEED AND TURN LEFT INTO GLENUEGI TURN RIGHT INTO LAUTH AND THEN LEFT INTO CROMPTON STREET, TURN LEFT INTO SHEP ROAD, RIGHT INTO ESCOMBE ROAD AND LEFT INTO CHELSEA AVENUE AND LEFT INTO NEW GERMANY SHOPPING CENTRE. RETURN: FROM NEW GERMANY DROP OFF/PICK UP POINT TURN RIGHT INTO CHELASEA AVENUE AND RIGHT INTO ESCOMBE ROAD, LEFT INTO SHEPSTONE ROAD AND RIGHT INTO CROMPTON PI AND TURN RIGHT INTO OLD MAIN ROAD THEN LEFT INTO ANDERSON STREET TAXI RANK IN PINETOWN, TURN LEFT INTO OLD MAIN ROAD WHICH BECOME RICHMOND ROAD M1 THEN T IS THE SAME AS FORWARD ROUTE. 12.2 FROM DASSENHOEK TAXI RANK INTO MILKY WAY, PROCEED STRAIGHT AND TURN LEFT INTO RICHMOND ROAD M1 WHICH BECOMES RICHMOND ROAD, TURN RIGHT ONTO THE NS FREE RAMP TOWARDS DURBAN, PROCEED ALONG OLD DUTCH ROAD WHICH BECOMES ALICE STR THEN RIGHT INTO MARKET ROAD AND RIGH	1) App	plication N	lumber: APP0091328	2)	Gazette Number: LGKZNG19-2017-AUG
ID NO. NOT APPLICABLE NOT APPLICABLE 7) Type of application: NEW OPERATING LICENCE 8) Operating Licence Number: NOTAV. 9) Vehicle Type: MINIBUS TAXI 10) 1 X 9-16 (SEATED) + 0 (STANDING) 11) Region: DURBAN CENTRAL 10) 1 X 9-16 (SEATED) + 0 (STANDING) 12.1 DASSENHOEK TO PINETOWN VIA GERMANY. FROM DASSENHOEK TAXI RANK TURN LEFT INTO MILKY WAY, PROCEED AND TURN LEFT INTO RICHMOND ROAD M1 WHICH BECOMES RICHMOND ROAD THEN TURN LEFT INTO GLENUEGII TURN RIGHT INTO ESCOMBE ROAD AND LEFT INTO CHELSEA AVENUE AND LEFT INTO SHEP ROAD, RIGHT INTO ESCOMBE ROAD AND LEFT INTO CHELSEA AVENUE AND LEFT INTO NEW GERMANY SHOPPING CENTRE. RETURN: FROM NEW GERMANY DROP OFF/PICK UP POINT TURN RIGHT INTO CHELASEA AVENUE AND RIGHT INTO ESCOMBE ROAD, LEFT INTO SHEPSTONE ROAD AND RIGHT INTO CROMPTON PI AND TURN RIGHT INTO OLD MAIN ROAD THEN LEFT INTO ANDERSON STREET TAXI RANK IN PINETOWN, TURN LEFT INTO OLD MAIN ROAD THEN LEFT INTO ANDERSON STREET TAXI RANK IN PINETOWN, TURN LEFT INTO MILKY WAY, PROCEED STRAIGHT AND TURN LEFT INTO IS THE SAME AS FORWARD ROUTE. 12.2 FROM DASSENHOEK TAXI RANK INTO MILKY WAY, PROCEED STRAIGHT AND TURN LEFT INTO RICHMOND ROAD M1 WHICH BECOMES RICHMOND ROAD, THEN SERVICE ROAD THEN PROCEED TUNIVERSITY AVENUE RANK NO.98 FROM RANK NO.98 UNIVERSITY AVENUE TURN RIGHT INTO LANCERS ROAD AND RIGHT INTO CANON GATE ROAD AND RIGHT INTO LANCERS ROAD AND RIGHT INTO CANON GATE ROAD AND PROCEED ONTO THE N3 FREE WAY RAMP, PROC ALONG RIS FREE WAY RAMP, PROC ALONG RIS FREE WAY RAMP, NO.98		NO . 71011	70345085	4)	26975 IMPOLA MILKY DASSENHOEK
 9) Vehicle Type: MINIBUS TAXI 10) 1 X 9-16 (SEATED) + 0 (STANDING) 11) Region: DURBAN CENTRAL 12.1 DASSENHOEK TO PINETOWN VIA GERMANY. FROM DASSENHOEK TAXI RANK TURN LEFT INTO MILKY WAY, PROCEED AND TURN LEFT INTO RICHMOND ROAD M1 WHICH BECOMES RICHMOND ROAD THEN TURN LEFT INTO GLENUEGI TURN RIGHT INTO LAUTH AND THEN LEFT INTO CROMPTON STREET, TURN LEFT INTO SHEP ROAD, RIGHT INTO ESCOMBE ROAD AND LEFT INTO CHELSEA AVENUE AND LEFT INTO NEW GERMANY SHOPPING CENTRE. RETURN: FROM NEW GERMANY DROP OFF/PICK UP POINT TURN RIGHT INTO CHELASEA AVENUE AND RIGHT INTO ESCOMBE ROAD, LEFT INTO SHEPSTONE ROAD AND RIGHT INTO CROMPTON PI AND TURN RIGHT INTO OLD MAIN ROAD THEN LEFT INTO ANDERSON STREET TAXI RANK IN PINETOWN, TURN LEFT INTO OLD MAIN ROAD THEN LEFT INTO ANDERSON STREET TAXI RANK IN PINETOWN, TURN LEFT INTO OLD MAIN ROAD WHICH BECOME RICHMOND ROAD M1 THEN T IS THE SAME AS FORWARD ROUTE. 12.2 FROM DASSENHOEK TAXI RANK INTO MILKY WAY, PROCEED STRAIGHT AND TURN LEFT INTO MIRKET ROAD AND RIGHT AGAIN INTO SERVICE ROAD THEN SFREET RAMP TOWARDS DURBAN, PROCEED ALONG OLD DUTCH ROAD WHICH BECOMES ALICE STI THEN RIGHT INTO MARKET ROAD AND RIGHT AGAIN INTO SERVICE ROAD THEN PROCEED TUNIVERSITY AVENUE RANK NO.98 FROM RANK NO.98 UNIVERSITY AVENUE TURN RIGHT INTO LANCERS ROAD AND RIGHT INTO CANON GATE ROAD AND PROCEED ONTO THE N3 FREE WAY RAMP, PROCALONG N3 FREE WAY AND TURN LEFT INTO RICHMOND ROAD M1 WHICH BECOMES OLD RIC ROAD THEN INTO CANON GATE ROAD AND PROCEED ONTO THE N3 FREE WAY RAMP, PROCALONG N3 FREE WAY AND TURN LEFT INTO RICHMOND ROAD M1 WHICH BECOMES OLD RIC ROAD, TURN RIGHT ONTO MILKY WAY THEN THE REST IS THE SAME AS FORWARD ROUTE. 	5) Exis ID N	isting Lice NO. NOT A	nce Holder: NOT APPLICABLE PPLICABLE	6)	
 11) Region: DURBAN CENTRAL 12.1 DASSENHOEK TO PINETOWN VIA GERMANY. FROM DASSENHOEK TAXI RANK TURN LEFT INTO MILKY WAY, PROCEED AND TURN LEFT INTO RICHMOND ROAD M1 WHICH BECOMES RICHMOND ROAD THEN TURN LEFT INTO GLENUEGII TURN RIGHT INTO LAUTH AND THEN LEFT INTO CROMPTON STREET, TURN LEFT INTO SHEP ROAD, RIGHT INTO ESCOMBE ROAD AND LEFT INTO CHELSEA AVENUE AND LEFT INTO NEW GERMANY SHOPPING CENTRE. RETURN: FROM NEW GERMANY DROP OFF/PICK UP POINT TURN RIGHT INTO CHELASEA AVENUE AND LEFT INTO NEW GERMANY SHOPPING CENTRE. RETURN: FROM NEW GERMANY DROP OFF/PICK UP POINT TURN RIGHT INTO CHELASEA AVENUE AND RIGHT INTO CLO MAIN ROAD THEN LEFT INTO AND ROAD AND RIGHT INTO CROMPTON PI AND TURN RIGHT INTO OLD MAIN ROAD THEN LEFT INTO ANDERSON STREET TAXI RANK IN PINETOWN, TURN LEFT INTO OLD MAIN ROAD WHICH BECOME RICHMOND ROAD M1 THEN TI IS THE SAME AS FORWARD ROUTE. 12.2 FROM DASSENHOEK TAXI RANK INTO MILKY WAY, PROCEED STRAIGHT AND TURN LEFT INTO MARKET ROAD AND RIGHT AGAIN INTO SERVICE ROAD THEN 3 FREE RAMP TOWARDS DURBAN, PROCEED ALONG OLD DUTCH ROAD WHICH BECOMES ALICE STI THEN RIGHT INTO MARKET ROAD AND RIGHT AGAIN INTO SERVICE ROAD THEN PROCEED TUNIVERSITY AVENUE RANK NO.98 FROM RANK NO.98 UNIVERSITY AVENUE TURN RIGHT INTO LANCERS ROAD AND RIGHT INTO CANON GATE ROAD AND PROCEED ONTO THE N3 FREE WAY RAMP, PROCE ALONG N3 FREE WAY AND TURN LEFT INTO RICHMOND ROAD M1 WHICH BECOMES OLD RIC ROAD, TURN RIGHT ONTO MILKY WAY THEN THE REST IS THE SAME AS FORWARD ROUTE. 	7) Тур	pe of appli	cation: NEW OPERATING LICENCE	8)	Operating Licence Number: NOTAVAILABLE
 12.1 DASSENHOEK TO PINETOWN VIA GERMANY. FROM DASSENHOEK TAXI RANK TURN LEFT INTO MILKY WAY, PROCEED AND TURN LEFT INTO RICHMOND ROAD M1 WHICH BECOMES RICHMOND ROAD THEN TURN LEFT INTO GLENUEGII TURN RIGHT INTO LAUTH AND THEN LEFT INTO CROMPTON STREET, TURN LEFT INTO SHEP ROAD, RIGHT INTO ESCOMBE ROAD AND LEFT INTO CHELSEA AVENUE AND LEFT INTO NEW GERMANY SHOPPING CENTRE. RETURN: FROM NEW GERMANY DROP OFF/PICK UP POINT TURN RIGHT INTO CHELASEA AVENUE AND LEFT INTO NEW GIRMANY SHOPPING CENTRE. RETURN: FROM NEW GERMANY DROP OFF/PICK UP POINT TURN RIGHT INTO CHELASEA AVENUE AND RIGHT INTO ESCOMBE ROAD, LEFT INTO SHEPSTONE ROAD AND RIGHT INTO CROMPTON PI AND TURN RIGHT INTO OLD MAIN ROAD THEN LEFT INTO ANDERSON STREET TAXI RANK IN PINETOWN, TURN LEFT INTO OLD MAIN ROAD WHICH BECOME RICHMOND ROAD M1 THEN T IS THE SAME AS FORWARD ROUTE. 12.2 FROM DASSENHOEK TAXI RANK INTO MILKY WAY, PROCEED STRAIGHT AND TURN LEFT INTO RICHMOND ROAD M1 WHICH BECOMES RICHMOND ROAD, TURN RIGHT ONTO THE N3 FREE RAMP TOWARDS DURBAN, PROCEED ALONG OLD DUTCH ROAD WHICH BECOMES ALICE STIT THEN RIGHT INTO MARKET ROAD AND RIGHT AGAIN INTO SERVICE ROAD THEN PROCEED T UNIVERSITY AVENUE ROAD AND RIGHT AGAIN INTO SERVICE ROAD AND RIGHT INTO CANON GATE ROAD AND RIGHT INTO LANCERS ROAD AND RIGHT INTO CANON GATE ROAD AND PROCEED ONTO THE N3 FREE WAY RAMP, PROCE ALONG N3 FREE WAY AND TURN LEFT INTO RICHMOND ROAD M1 WHICH BECOMES OLD RIC ROAD, TURN RIGHT ONTO MILKY WAY THEN THE REST IS THE SAME AS FORWARD ROUTE. 	9) Veh	hicle Type	: MINIBUS TAXI	10)	1 X 9-16 (SEATED) + 0 (STANDING)
 FROM DASSENHOEK TAXI RANK TURN LEFT INTO MILKY WAY, PROCEED AND TURN LEFT INTO RICHMOND ROAD M1 WHICH BECOMES RICHMOND ROAD THEN TURN LEFT INTO GLENUEGII TURN RIGHT INTO LAUTH AND THEN LEFT INTO CROMPTON STREET, TURN LEFT INTO SHEP ROAD, RIGHT INTO ESCOMBE ROAD AND LEFT INTO CHELSEA AVENUE AND LEFT INTO NEW GERMANY SHOPPING CENTRE. RETURN: FROM NEW GERMANY DROP OFF/PICK UP POINT TURN RIGHT INTO CHELASEA AVENUE AND LEFT INTO NEW GIGHT INTO ESCOMBE ROAD, LEFT INTO SHEPSTONE ROAD AND RIGHT INTO CROMPTON PI AND TURN RIGHT INTO OLD MAIN ROAD THEN LEFT INTO ANDERSON STREET TAXI RANK IN PINETOWN, TURN LEFT INTO OLD MAIN ROAD THEN LEFT INTO ANDERSON STREET TAXI RANK IN PINETOWN, TURN LEFT INTO OLD MAIN ROAD WHICH BECOME RICHMOND ROAD M1 THEN T IS THE SAME AS FORWARD ROUTE. 12.2 FROM DASSENHOEK TAXI RANK INTO MILKY WAY, PROCEED STRAIGHT AND TURN LEFT INTO RICHMOND ROAD, TURN RIGHT ONTO THE N3 FREE RAMP TOWARDS DURBAN, PROCEED ALONG OLD DUTCH ROAD WHICH BECOMES ALICE STI THEN RIGHT INTO MARKET ROAD AND RIGHT AGAIN INTO SERVICE ROAD THEN PROCEED T UNIVERSITY AVENUE RANK NO.98 FROM RANK NO.98 UNIVERSITY AVENUE TURN RIGHT INTO LANCERS ROAD AND RIGHT INTO CANON GATE ROAD AND PROCEED ONTO THE N3 FREE WAY RAMP, PROC ALONG N3 FREE WAY AND TURN LEFT INTO RICHMOND ROAD M1 WHICH BECOMES OLD RIC ROAD, TURN RIGHT ONTO MILKY WAY THEN THE REST IS THE SAME AS FORWARD ROUTE. 	11) Reg	gion: DUR	BAN CENTRAL		
 RICHMOND ROAD M1 WHICH BECOMES RICHMOND ROAD THEN TURN LEFT INTO GLENUEGII TURN RIGHT INTO LAUTH AND THEN LEFT INTO CROMPTON STREET, TURN LEFT INTO SHEP ROAD, RIGHT INTO ESCOMBE ROAD AND LEFT INTO CHELSEA AVENUE AND LEFT INTO NEW GERMANY SHOPPING CENTRE. RETURN: FROM NEW GERMANY DROP OFF/PICK UP POINT TURN RIGHT INTO CHELASEA AVENUE AND RIGHT INTO ESCOMBE ROAD, LEFT INTO SHEPSTONE ROAD AND RIGHT INTO CROMPTON PI AND TURN RIGHT INTO OLD MAIN ROAD THEN LEFT INTO ANDERSON STREET TAXI RANK IN PINETOWN, TURN LEFT INTO OLD MAIN ROAD WHICH BECOME RICHMOND ROAD M1 THEN T IS THE SAME AS FORWARD ROUTE. 12.2 FROM DASSENHOEK TAXI RANK INTO MILKY WAY, PROCEED STRAIGHT AND TURN LEFT INTO RICHMOND ROAD M1 WHICH BECOMES RICHMOND ROAD, TURN RIGHT ONTO THE N3 FREE RAMP TOWARDS DURBAN, PROCEED ALONG OLD DUTCH ROAD WHICH BECOMES ALICE STI THEN RIGHT INTO MARKET ROAD AND RIGHT AGAIN INTO SERVICE ROAD THEN PROCEED T UNIVERSITY AVENUE RANK NO.98 FROM RANK NO.98 UNIVERSITY AVENUE TURN RIGHT INTO LANCERS ROAD AND RIGHT INTO ROAD THEN INTO CANON GATE ROAD AND PROCEED ONTO THE N3 FREE WAY RAMP, PROC ALONG N3 FREE WAY AND TURN LEFT INTO RICHMOND ROAD M1 WHICH BECOMES OLD RIC ROAD, TURN RIGHT ONTO MILKY WAY THEN THE REST IS THE SAME AS FORWARD ROUTE. 	12.1	DASSEN	HOEK TO PINETOWN VIA GERMANY.		
 RIGHT INTO ESCOMBE ROAD, LEFT INTO SHEPSTONE ROAD AND RIGHT INTO CROMPTON PER AND TURN RIGHT INTO OLD MAIN ROAD THEN LEFT INTO ANDERSON STREET TAXI RANK IN PINETOWN, TURN LEFT INTO OLD MAIN ROAD WHICH BECOME RICHMOND ROAD M1 THEN T IS THE SAME AS FORWARD ROUTE. 12.2 FROM DASSENHOEK TAXI RANK INTO MILKY WAY, PROCEED STRAIGHT AND TURN LEFT INTO RICHMOND ROAD M1 WHICH BECOMES RICHMOND ROAD, TURN RIGHT ONTO THE N3 FREE RAMP TOWARDS DURBAN, PROCEED ALONG OLD DUTCH ROAD WHICH BECOMES ALICE STETHEN RIGHT INTO MARKET ROAD AND RIGHT AGAIN INTO SERVICE ROAD THEN PROCEED T UNIVERSITY AVENUE RANK NO.98 FROM RANK NO.98 UNIVERSITY AVENUE TURN RIGHT INTO LANCERS ROAD AND RIGHT INTO ROAD THEN INTO CANON GATE ROAD AND PROCEED ONTO THE N3 FREE WAY RAMP, PROCEAD THEN RIGHT ONTO MILKY WAY THEN THE REST IS THE SAME AS FORWARD ROUTE. 	 - 	RICHMON TURN RIG ROAD, RIG GERMAN	D ROAD M1 WHICH BECOMES RICHMOND HT INTO LAUTH AND THEN LEFT INTO CR GHT INTO ESCOMBE ROAD AND LEFT INTO / SHOPPING CENTRE.	0 ROAI	D THEN TURN LEFT INTO GLENUEGIE ROAD, FON STREET, TURN LEFT INTO SHEPSTONE
RICHMOND ROAD M1 WHICH BECOMES RICHMOND ROAD, TURN RIGHT ONTO THE N3 FREE RAMP TOWARDS DURBAN, PROCEED ALONG OLD DUTCH ROAD WHICH BECOMES ALICE STI THEN RIGHT INTO MARKET ROAD AND RIGHT AGAIN INTO SERVICE ROAD THEN PROCEED T UNIVERSITY AVENUE RANK NO.98 FROM RANK NO.98 UNIVERSITY AVENUE TURN RIGHT INTO LANCERS ROAD AND RIGHT INTO ROAD THEN INTO CANON GATE ROAD AND PROCEED ONTO THE N3 FREE WAY RAMP, PROC ALONG N3 FREE WAY AND TURN LEFT INTO RICHMOND ROAD M1 WHICH BECOMES OLD RIC ROAD, TURN RIGHT ONTO MILKY WAY THEN THE REST IS THE SAME AS FORWARD ROUTE.		RIGHT IN AND TURI PINETOW	TO ESCOMBE ROAD, LEFT INTO SHEPSTO N RIGHT INTO OLD MAIN ROAD THEN LEF N, TURN LEFT INTO OLD MAIN ROAD WHI	NE RO	OAD AND RIGHT INTO CROMPTON PROCEED O ANDERSON STREET TAXI RANK IN
ROAD THEN INTO CANON GATE ROAD AND PROCEED ONTO THE N3 FREE WAY RAMP, PROC ALONG N3 FREE WAY AND TURN LEFT INTO RICHMOND ROAD M1 WHICH BECOMES OLD RIC ROAD, TURN RIGHT ONTO MILKY WAY THEN THE REST IS THE SAME AS FORWARD ROUTE.		RICHMON RAMP TO THEN RIG	D ROAD M1 WHICH BECOMES RICHMOND WARDS DURBAN, PROCEED ALONG OLD I HT INTO MARKET ROAD AND RIGHT AGAI) ROAI DUTCI	D, TURN RIGHT ONTO THE N3 FREE WAY H ROAD WHICH BECOMES ALICE STREET
12.3 DASSENHOEK TO WESTMEAD VIA MARIANRIDGE, KTT, NPA AND SURPRISE FARM.		ROAD THI ALONG N	EN INTO CANON GATE ROAD AND PROCE 3 FREE WAY AND TURN LEFT INTO RICHM	ed on Iond F	NTO THE N3 FREE WAY RAMP, PROCEED ROAD M1 WHICH BECOMES OLD RICHMOND
FROM: DASSENHOEK TAXI RANK PROCEED ALONG MULKY AND TURN LEFT INTO M1 WHICH BECOMES RICHMOND ROAD, TURN LEFT INTO SWANFIELD ROAD, LEFT INTO AUBREY ROAD LEFT INTO GILITS ROAD AND LEFT INTO WESTMEAD TAXI STOP. RETURN. FROM: WESTMEAD TAXI STOP TURN RIGHT INTO SWANFIELD ROAD, RIGHT INTO RICHMONI WHICH BECOMES M1, TURN RIGHT INTO MILKY WAY AND PROCEED TO DASSENHOEK.	I	FROM: D BECOMES LEFT INTO RETURN. FROM: V	ASSENHOEK TAXI RANK PROCEED ALON S RICHMOND ROAD, TURN LEFT INTO SWA D GILITS ROAD AND LEFT INTO WESTMEA VESTMEAD TAXI STOP TURN RIGHT INTO S	G MUL ANFIEI D TAX SWAN	LKY AND TURN LEFT INTO M1 WHICH LD ROAD, LEFT INTO AUBREY ROAD THEN (I STOP. IFIELD ROAD, RIGHT INTO RICHMOND ROAD,

	bepartment: Transport Province of Kw		GAZETTE LGKZNG19-2017- AUG REGION: ALL
12.4	STOPS, WHICH EXCLUDE 2. ON INBOUND TRIP TO N3, UNTIL REACHING UN 3. ON THE RETURN TRIP MILKY WAY. 4. ENTRY OR RANKING O PERMISSION OF THE LAM 5. WITHOUT HAVING ENT ROUTE AS CONTEMPLAT DOWN OF PASSENGERS BE SUPPLIED TO THE BC 6. AT RANKS, WHETHER	E BUS STOPS. DURBAN, NO PASSENGERS MAY IVERSITY AVENUE TAXI RANK. TO DASSENHOEK, NO PASSENG ON PRIVATE PROPERTY IS NOT F NDLORD, A COPY OF WHICH MU TERED INTO AN AGREEMENT WI TED BY SECTION 88(2)(B) OF ACT ON SUCH ROUTE IS NOT PERM DARD. ON-STREET OR OFF-STREET, O	ONLY AT DESIGNATED TAXI RANKS OR TAXI Y BE PICKED UP END ROUTE FROM ENTERING GERS MAY BE SET DOWN UNTIL REACHING PERMITTED WITHOUT THE WRITTEN ST BE SUPPLIED TO THE BOARD. TH OTHER OPERATORS ON A COMMON If 22 OF 2000, THE PICKING UP OR SETTING ITTED. A COPY OF SUCH AGREEMENT MUST NLY THE TAXIS THAT CAN BE UPY THE RANK. EXCESS VEHICLES MUST
12.5	FROM DASSENHOEK TO OF PASSENGERS EN RO		ZN ONLY.NO PICKING UP OR SETTING DOWN

		transport Department: Transport		GAZETTE LGKZNG19-2017- AUG			
	Shrang Shift	Province of KwaZulu-Natal		REGION: ALL			
1) A	Application	Number: APP0091331	2)	Gazette Number: LGKZNG19-2017-AUG			
	Applicant: B D NO. 58080 Association: T.O.A		4)	Applicant Address: P O BOX 71840 PIETERMARITZBURG PKWAZULU NATAL			
	Existing Licence Holder: NOT APPLICABLE ID NO. NOT APPLICABLE			3200 Existing Licence Holder Address: NOT APPLICABLE			
7) 1	ype of appl	ication: NEW OPERATING LICENCE	8)	Operating Licence Number: NOTAVAILABLE			
9) \	/ehicle Type	e: MINIBUS	10)	1 X 14 (SEATED) + 0 (STANDING)			
11) F	Region: UM	GUNGUNDLOVU					
12.1	1. MAFUN	IZE – PIETERMARITZBURG					
	INBOUND. FROM: MAFUNZE ROUTE VIA D1123, D1124, MR 7, EDENDALE, LONGMARKET, RETIEF, BERG TO BERG STREET RANK NO. 5 – BELOW EAST (KPC0028). OUTBOUND. FROM BERG STREET RANK NO. 5 - BELOW EAST (KPC0028)" ROUTE VIA BERG, EAST, PIETERMARITZ, PINE, KEATE, EDENDALE, MR 7, D1124, D1123 TO MAFUNZE – D1123(KPV0036).						
12.2	2. GIBSO	N GATE TO PITERMARITZBURG					
	ROUTE: N TO BERG) FROM: GIBSON GATE TERMINUS – SEVOI /IA UNNAMED ROAD, D1124, MR7, EDENDA STREET RANK NO.5 – BELOW EAST (KPC)	LE, L0 0028).	ONGMARKET, RETIÉF, BERG			
	ROUTE V	ND FROM: BERG STREET RANK, NO. 5 BEL IA BERG, EAST, PIETERMARITZ, PINE, KEA ON GATE TERMINUS – SEVONTEIN PRISON	TE, E	DENDALE, MR 7, D1124, UNNAMED ROAD			
12.3	3 4. MASWAZINI TO PIETERMARITZBURG.						
	INBOUND FROM: MASWAZINI TERMINUS – D1139 (KPV0084). ROUTE VIA D1139, P402, MR7, EDENDALE, LONGMARKET, RETIEF, BERG TO BERG STREET RANK NO.5 – BELOW EAST (KPC0028).						
	OUTBOUND FROM: BERG STREET RANK NO.5 BELOW EAST (KPC0028) "ROUTE VIA BERG, EAST, PIETERMARITZ, PINE, KEATE, EDENDALE, MR7, D1139 TO MASWAZINI TERMINUS – D1139 (KPV0084).						
12.4	MAGWAG	GWA TO PIETERMARITZBURG.					
	INBOUND: FROM MAGWAGWA TERMINUS – P390 (KPV0016). ROUTE: VIA P390, P399, MR7, EDENDALE, LONGMARKET, RETIEF, BERG TO EAST STREET CLINIC RANK – EAST OF BOOM (KPC0084).						
	OUTBOUND: FROM EAST STREET CLINIC RANK- EAST OFF BOOM (KPC0084) ROUTE: VIA EAST, BOOM, PINE, KEATE, EDENDALE, MR7, P390, P399 TO MAGWAGWA TERMINUS – P390 (KPV0016).						

	transport Department: Transport Province of KwaZulu-Natal	GAZETTE LGKZNG19-2017- AUG
12.5		REGION: ALL
12.5	INBOUND: FROM TAFULENI TERMINUS – D1128 (KPV0062) ROUTE VIA D1128, MR7, EDENDALE, LONGMARKET, RETIEF, BERG, EAS RANK – EAST OF BOOM (KPC0084).	ST TO EAST STREET CLINIC
	OUTBOUND:FROM EAST STREET CLINIC RANK- EAST OFF BOOM (KPC0 ROUTE VIA EAST, BOOM, PINE, KEATE, EDENDALE, MR7, D1128 TO TAF (KPV0062).	0084) FULENI TERMINUS – D1128
12.6	DINDI.	
	INBOUND: FROM DINDI TERMINUS – D1126 (KPV0068) TO EAST STREET BOOM (KPC0084). ROUTE: D1126, MR7, MOSES MABHIDA (EDENDALE), LANGALIBALELE (L HOOSEN HAFFEJEE (BERG), MASUKWANA (EAST).	
	OUTBOUND: FROM EAST STREET CLINIC RANK – EAST OFF BOOM (KPC (KPV0068) ROUTE: MASUKWANA (EAST), BOON, PINE, MOSES MABHIDA (EDENDA)	
	ALTERNATIVE ROUTINGS	
	NONE	
	RESTRICTION	
	NONE	
	SPECIAL CONDITIONS	
	NONE	
	DISPUTES AGAINST MAFUNZE, MPUMUZA, INADI, INCWADI TAXI ASSOC	CIATION
	NONE.	
12.7	ELANDSKOP.	
	INBOUND: FROM ELANDSKOP – ZONDI STORE TAXI TERMINUS MR7/ D1 RANK – BELOW EAST (KPC0028). ROUTE: D1122, MR7, MOSES MABHIDA (EDENDALE), LANGALIBALELE (L HOOSEN HAFFEJEE (BERG).	. ,
	OUTBOUND: FROM EAST STREET RANK NO.5 – BELOW EAST (KPC0028 STORE TAXI TERMINUS MR &/D1122(KPV0023). ROUTE: HOOSEN HAFFEJEE (BERG), MASUKWANA (EAST), BOOM, PIET MABHIDA (EDENDALE), MR7, D1122. ALTERNATIVE ROUTINGS. NONE.	
	RESTRICTION. NONE. SPECIAL CONDITIONS NONE DISPUTES AGAINST MAFUNZE, MPUMUZA, INADI, INCWADI TAXI ASSOC	CIATION.

		transport Department: Transport Province of KwaZulu-Natal		GAZETTE LGKZNG19-2017- AUG REGION: ALL			
12.8	9. DEEP	'DALE.					
	INBOUN	ND FROM: DEEPDALE TO BERG STRE	ET RANK NO9.5 – BELOW EAS	бТ (КРС0028).			
		P124, MR7, MOSES MABHIDA (EDENE EE (BERG).	DALE), LANGALIBALELE (LONG	MARKET), RETIEF, HOOSEN			
	OUTBOU	UND FROM: BERG STREET RANK NO.	5 – BELOW EAST (KPC0028) T	O DEEPDALE.			
		: HOOSEN HAFFEJEE (BERG), MASUK ALE), MR7, P124.	WANA (EAST), PIETERMARITZ	, PINE, MOSES MABHIDA			
	ALTERNATIVE ROUTINGS NONE RESTRICTION NONE SPECIAL CONDITIONS NONE DISPUTES AGAINST MAFUNZE, MPUMUZA, INADI, INCWADI TAXI ASSOCIATION NONE.						
12.9	10. NCW	ADI.					
	INBOUN	ND FROM: NCWADI TO BERG STREET	RANK NO.5 – BELOW EAST (K	(PC0028).			
	ROUTE: P121, MR7, MOSES MABHIDA (EDENDALE), LANGALIBALELE (LONGMARKET), RETIEF, HOOSEN HAFFEJEE (BERG).						
	OUTBOUND FROM: BERG STREET RANK NO.5 – BELOW EAST (KPC0028) TO NCWADI.						
	ROUTE: HOOSEN HAFFEJEE (BERG), MASUKWANA (EAST), PIETERMARITZ, PINE, MOSES MABHIDA (EDENDALE), MR7, P121.						
	DISPUTES AGAINST MAFUNZE, MPUMUZA, INADI, INCWADI TAXI ASSOCIATION NONE						
12.10	11. QANE	DA.					
	INBOUND FROM: QANDA TERMINUS – D1127 (KPV0065) TO EAST STREET CLINIC RANK – EAST OFF BOOM (KPC0084).						
	ROUTE: D1127, MR7, MOSES MABHIDA (EDENDALE), LANGALIBALELE (LONGMARKET), RETIEF, HOOSEN HAFFEJEE (BERG), MASUKWANA (EAST).						
	OUTBOUND FROM: EAST STREET CLINIC RANK - EAST OFF BOOM (KPC0084) TO QANDA TERMINUS						
	D1127 (KPV0065). ROUTE: MASUKWANA (EAST), BOOM, PINE, MOSES MABHIDA (EDENDALE) MR7, D1127.						
	ALTERNATIVE ROUTINGS NONE RESTRICTION NONE						
		L CONDITIONS					
	-	ES AGAINST MAFUNZE, MPUMUZA, IN	IADI, INCWADI TAXI ASSOCIAT	TION			

			transpo Department: Transport Province of K		al				GAZETTE LGKZNG19-2017- AUG REGION: ALL
1)	Ap	plication I	Number: APP00	091342		2)	C	Gazette Number: LG	KZNG19-2017-AUG
3)	ID As	NO. 57020	GRANGE AND	WESTGATE	ΤΑΧΙ	4)	З Е F	Applicant Address: 332 MBOZISA ROAD 3UFFER PIETERMARITZBUR 3201	
5)			nce Holder: No APPLICABLE	OT APPLICA	BLE	6)		Existing Licence Ho NOT APPLICABLE	lder Address:
7)	Ту	vpe of appli	ication: NEW C	PERATING I	LICENCE	8)	C	Dperating Licence N	lumber: NOTAVAILABLE
9)	Ve	hicle Type	: MINIBUS			10)	1	X 13 (SEATED) + 0	(STANDING)
11) Re	egion: UMO	GUNGUNDLOV	U					
12	2.1	ROAD, RI TRELAWN ROAD, IN INTO CHU FROM CIT STREET,	GHT INTO COF NEY ROAD, LEF TO WEST STRI JRCH STREET, IY TERMINUS	RBETT, LEFT FT INTO RICI EET, RIGHT , LEFT INTO INTO CEMMI E, RIGHT INT	INTO JEF HMOND RO INTO LONO OLD MARK ERICIAL RO	FRIES ROA DAD, INTO GMARKET KET STREE DAD, RIGH NDRA ROA	AD, ALE STF ET T IT IN D, II	LEFT INTO WHITE F EXANDRA ROAD, LE REET, LEFT INTO R O CITY TERMINUS. NTO LOOP STREET, NTO RICHMOND RO	EFT INTO COLLEGE ETIEF STREET, LEFT LEFT INTO WEST
12	2.2	LEFT INTO INTO EUG INTO EDE CHURCH	O LANGENHON SENE MARAIS INDALE ROAD, STREET, LEFT IY TERMINUS	/EN ROAD, F ROAD, RIGH , RIGHT INTC ⁻ INTO OLD M INTO COMM	RIGHT INTO T INTO SH D LONGMA MARKET TO ERCIAL RO	D ARUM RO ERWOOD RKET STR D CITY TEP DAD, RIGH	DAE RO, EE RMI T IN), RIGHT INTO ROY AD, RIGHT INTO DE T, LEFT INTO RETIE NUS. ITO LOOP STREET,	TO ROY CAMPBELL DR, CAMPBELL DR, RIGHT VONSHIRE ROAD, LEFT F STREET, LEFT INTO LEFT INTO EDENDALE
4								O TERMINUS AT NE	
12	2.3	HARTFOF ROAD, LE LONGMAI BOSHOFF FROM CIT LEFT INT	RD ROAD, RIGH FT INTO BARN RKET STREET, STREET, RIG TY TERMINUS D CAMPS DRIF	HT INTO SLA ISLEY RETU , LEFT TO RE HT INTO CH INTO COMM FT ROAD, RIG	NGSPRUIT RN TO CAI ETIEF STRI URCH STR ERCIAL RC GHT INTO I	TROAD, IN MPS DRIFT EET, LEFT EET, LEFT DAD, RIGH BARNSLEY	TO INT INT IN IN IN	IGHT INTO EDENDA TO PIETERMARITZ S TO OLD MARKET RI ITO LOOP STREET, DAD, RETURN TO C	LEFT INTO CAMPS DRIFT LEFT INTO CAMPS DRIFT ALE ROAD, RIGHT INTO STREET, LEFT INTO OAD TO CITY TERMINUS. LEFT INTO EDENDALE, AMPS DRIFT ROAD, IGHT INTO WHITE ROAD
		TO TERM TO WHITE ROAD, LE EDENDAL PIETERM	INUS AT WHIT E ROAD, LEFT FT INTO CAMF E ROAD, RIGH	e / Turnbui Into Hartf PS Drift RC It Into Lon T, Left Into	L ROAD. ORD ROAD OAD, LEFT GMARKET BOSHOFF	D, RIGHT I INTO BARI STREET,	NTC NSL LEF	O SLANGSPRUIT RO EY RETURN TO CA T TO RITIEF STREE	DAD, INTO PENTRITCH MPS DRIFT, RIGHT INTO
		LEFT INT	O CAMPS DRIF	T ROAD, RIG	GHT INTO I D SLANGSI	BARNSLEY	' RC	DAD, RETURN TO C	LEFT INTO EDENDALE, AMPS DRIFT ROAD, IGHT INTO WHITE ROAD

		transport Department: Transport Province of KwaZulu-Natal		GAZETTE LGKZNG19-2017- AUG REGION: ALL
12.4	5. SLANG	SPRUIT TO CITY TERMINUS (PMB).		
	INTO BAK RETURN PENTRICI	ROUTE:FROM SLANGSPRUIT TERMIN EWELL ROAD, LEFT INTO TURNBULL F TO TURNBULL ROAD, RIGHT INTO BAK H ROAD LEFT INTO CAMPS DRIFT ROA LEFT INTO RETIEF STREET, LEFT INTO MINUS.	OAD, INTO WHITE ROAD, TO EWELL ROAD, RIGHT INTO SL D, RIGHT INTO EDENDALE, RI	GRANGE SCHOOL, ANGSPRUIT ROAD, INTO GHT INTO LONGMARKET
	LEFT INT SLANGSF SCHOOL	ND ROUTE: FROM CITY TERMINUS INTO DEDENDALE ROAD, LEFT INTO CAMPS PRUIT ROAD, LEFT INTO BAKEWELL, IN RETURN TO TURNBULL ROAD, INTO B/ GA ROAD.	DRIFT ROAD, RIGHT INTO PE TO TURNBULL ROAD, INTO WI	NTRICH ROAD, INTO HITE ROAD, TO GRANGE
12.5	6. RICHM	OND CREST TO CITY TERMINUS (PMB)		
	ROAD, LE RETIEF S	ROUTE: FROM SOUTHGATE SHOPPIN FT INTO COLLEGE ROAD, INTO WEST TREET, LEFT INTO CHURCH STREET, L	STREET, RIGHT INTO LONGM/ EFT INTO OLD MARKET ROAD	ARKET STREET, LEFT AT TO CITY TERMINUS.
	INTO WES	ND ROUTE: FROM CITY TERMINUS INT ST STREET, INTO COLLEGE ROAD, RIG MURRAY ROAD AND RETURN TO SOU S.	HT INTO ALEXANDRA ROAD, I	NTO RICHMOND ROAD TO
12.6	NAPIERV	LLE TO CITY TERMINUS (VIA MAYOR'S	WALK).	
	ROY CAM CAMPBEL LEFT INTO NEVILLE INTO PIE	ROUTE: FROM TERMINUS AT NEW PR IPBELL DR, LEFT INTO LANGENHOVEN L DR, LEFT INTO NEVILLE ROAD, RIGH O GARDENS ROAD, RIGHT INTO BEVEF ROAD, RIGHT INTO MAYOR'S WALK, IN FERMARITZ STREET, LEFT INTO BOSH FERMINUS.	ROAD, RIGHT INTO ARUM RO T INTO NIENABER ROAD, LEF RLEY ROAD, RIGHT INTO LAFF TO BERG STREET, RIGHT INTO	AD LEFT INTO ROY T INTO NEVILLE ROAD, AN ROAD, LEFT INTO D RETIEF STREET, RIGHT
	оитвои	ND ROUTE:		
		TY TERMINUS INTO COMMERCIAL ROA GHT INTO DEVONSHIRE ROAD, INTO E	,	_

		transport Department: Transport Province of KwaZulu-Natal	GAZETTE LGKZNG19-2017- AUG REGION: ALL
12.7	7. FRANC	E/NANAZANE/MPUMELELO.	
	SERVICE ROUTE: V (NANAZA) (RICHMO)	: FROM GRANGE TERMINUS-OFF WHITE TURNBULL (KPR0160) TO CI (KPC0003). VHITE, TURNBULL, BAKEWELL, SIKHUMBUSO NGWENYA (SLANGSPR NE AREA),CORBETT, JORDAAN, UNNAMED (MPUMELELO AREA),ROU ND)FOXHILL, RETURN REGGIE HADEBE(RICHMOND),ALEXANDRA, CO BALELE(LONGMARKET)RETIEF, PIETERMARITZ, BOSHOFF, CHURCH,	UIT),UNNAMED ROAD ITE 9CREGGIE HADEBE DLLEGE, WEST,
	TURNBUL ROOUTE: ALEXAND (RICHMO) 9C,UNNA	ND: FROM:CITY TERMINAL-BUS TAXI SERVICE (KPC0003) TO GRANGI LL (KPR0160) CHIEF ALBERT LUTHULI(COMMERCIAL),JABU NDLOVU(LOOP),WES RA, REGGIE HADEBE(RICHMOND), FOXHILL, RETURN REGGIE HADE ND),ROUTE9C,UNNAMED ROADS(FRANCE AREA)ROUTE9C ROUTE 7 MDE ROAD(MPUMELELO AREA)SIKHUMBUZONGWENYA (SLANGSPR LL WHITE.	ST, COLLEGE, BE RETURN ROUTE
	ALTERNA	TE ROUTINGS.	
	(SLANGS (MPUMEL 9C REGG	, TURNBULL, BAKEWELL, SIKHUMBUZO NGWENYA(SIKHUMBUZO NG PRUIT),UNNAMED ROAD (NANAZANE AREA),CORBETT, JORDAAN, UN ELO AREA, ROUTE 9C,ROUTE 7 RETURN ROUTE 9C,UNNAMED ROAL IE HADEBE(RICHMOND)FOXHILL, RETURN REGGIE HADEBE(RICHMO DURBAN),LANGALIBALELE(LONGMARKET) RETIEF, PIETERMARITZ, BO	INAMED ROADS DS(FRANCE AREA),ROUTE IND) ALEXANDRA, ALAN
	(RICHMO AREA) R	ND: ALBERT LUTHULI(COMMERCIAL),ALAN PATON (DURBAN)ALEXANDR/ ND), FOXHILL, RETURN REGGIE HADEBE (RICHMOND),ROUTE 9C,UN OUTE 9C,ROUTE 7,RETURNROUTE 9C, UNNAMED ROADS(MPUMELEI A(SLANGSPRUIT) BAKEWELL, TURNBULL, WHITE.	NAMED ROADS(FRANCE
		TIONS CONDITIONS	
	NONE DISPUTES NONE.	S AGAINST GRANGE & WESTGATE TAXI ASSOCIATION	

			transport Department: Transport Province of KwaZulu-Natal		GAZETTE LGKZNG19-2017- AUG REGION: ALL
1)	Ар	plication N	lumber: APP0091345	2)	Gazette Number: LGKZNG19-2017-AUG
3)	ID As	NO. 72040	EGINALD MFULONGASHI XABA 65528086 PINETOWN TAXI OWNERS ASSOC.(HILL	4)	Applicant Address: 28 SANDHURST AVENUE NEW GERMANY PINETOWN KWA-ZULU NATAL 3620
5)			nce Holder: NOT APPLICABLE APPLICABLE	6)	Existing Licence Holder Address: NOT APPLICABLE
7)	Ту	pe of appli	cation: NEW OPERATING LICENCE	8)	Operating Licence Number: NOTAVAILABLE
9) 11)		• •	: MINIBUS BAN WEST	10)	1 X 12 (SEATED) + 0 (STANDING)
12.1		<u> </u>	WN TO SPRINGFIELD PARK.		
		ROAD (M3 N2. TURN INDUSTRI		PROCI	
			ANKING IS PERMITTED IN SPRINGFIELD AI ESIGNATED TAXI STOPS.	ND PA	SSENGERS MAY ONLY BE PICKED UP AND OR
12.2		PINETOW	N TO DURBAN MARKET.		
		ROAD (M3 DURBAN LEFT OFF DUTCH R UP PASSE RETURN ALONG M	31) AN PROCEED TO JOIN INTO M13 AND F PROCEED LEFT TO BRICK FIELD ROAD TO THE N3 AT TOLLGATE TO DROP OFF ONL OAD, TURN RIGHT INTO MARKET ROAD AN ENGERS.	PROCE DRO LY. RE ND PR D SOL	OCEED TO RANK 122 TO DROP OFF AND PICK JTH TO JAN SMUTS HIGHWAY AND PROCEED
		ALTERNA	TIVE 1.		
12.3		ROAD (M3 ROAD NO RETURN /	31) AND PROCEED ALONG (M31 TO M13 BE	ECOM	O ANDERSON ROAD, RIGHT INTO OLD MAIN ING JAN SMUTS HIGHWAY, LEFT INTO BEREA HT INTO MARKET ROAD TO RANK 122 AND
.2.0		FROM PIN GRIMSBY M30/SOU ROAD, LE ROAD, LE PARDY RI INTO N2 A ROAD, LE FRAME T/ DROPPIN	NETOWN HILL STREET TAXI RANK SAME A ROAD, PASS CLAIRWOOD HOSPITAL TAX IH COAST ROAD, LEFT INTO PRINCE MCW FT INTO R102 DROPPING PASSENGERS, E GHT INTO OLD MAIN ROAD AND RANK AT OAD. RETURN TRIP: RETURN TO M35/OLD AND TAKE LEFT TO N3 TAKE LEFT INTO M1	I STO /AYIZE BECOI THE II MAIN I3, TA I3, TA TO ESO ROAD	ROAD, TURN RIGHT INTO R102 AND LEFT KE LEFT EDEN ROAD, RIGHT M5/ STAPLETON COMBE ROAD, DROPPING PASSENGERS AT , TURN RIGHT INTO CROMPTON STREET
12.4		ROAD, RI (M19), TU		ASSEN	INTO HILL STREET, JOINING ANDERSON IGERS, TURN LEFT AT ST. JOHNS AVENUE O PHOENIX HIGHWAY AND PROCEED TO HILL

		transport Department: Transport Province of KwaZulu-Na	atal	GAZETTE LGKZNG19-2017- AUG REGION: ALL
12.5	PINETOV	VN TO WESTWOOD MALL	VIA WESTVILLE NORTH.	
	PROCEE CENTRE	D TO COWIES HILL JOIN N	IO 580 RIGHT INTO ANDERSON ROAD M13, PICK UP AND DROP OFF ALONG UNIVERSITY ROAD / ESSEX TERRANG	THE ROUTE E.G. WESTVILLE
12.6	PINETOV	VN TO UNIVERSITY OF KV	WAZULU NATAL VIA WESTVILLE NORT	Ή.
	COWIES STRAIGH CONDITIO	HILL AND JOIN M13, DRO	RIGHT INTO ANDERSON, RIGHT INTO (IP AND PICK UP PASSENGERS AT WES VILLE CAMPUS AND RETURN USING T ICKING UP OF PASSENGERS OUTSID! ACE) ON RETURN TRIP.	STVILLE CENTRE AND PROCEED THE SAME ROUTE.
12.7	PINETOV	VN –MPUMALANGA T/SHIF	Ρ.	
	ROAD – 1 STOP-DF TAXI STC PICKING PASSENG WALLER TAXI STC T/SHIP TI TAXI STC UP PASS PASSENG	TURN LEFT AT THE ROBO ROPPING -TO GILLITS TA OP DROPPING AND PICKI UP PASSENGERS JOIN N GERS -ON THE N3 AT THI S GARAGE TAXI STOP DR OP DROPPING AND PICKIN URN LEFT TO UNIT 6(H) T OP DROPPING AND PICKIN ENGERS-UNIT 1 (A), BACI GERS AND RETURN TO P	ET TAXI RANK TURN RIGHT HILL STRE DT INTO OLD MAIN RD, RIGHT INTO M XI STOP DROPPING AND PICKING UP I ING UP PASSENGERS -TO POLO PON I3-TO CLIFFDALE TAXI STOP DROPPIN E HAMMARSDALE INTERCHANGE TUR ROPPING AND PICKING UP PASSENGE NG UP PASSENGERS-CROSS THE BRI AXI STOP DROPPING AND PICKING UF NG UP PASSENGERS UNIT 4(D) TAXI S K TO MPUMALANGA TAXI RANK DROP INETOWN TAXI RANK ALONG THE SAM	13 PROCEED TO KLOOF TAXI PASSENGERS- TO EMBERTON Y TAXI STOP DROPPING AND IG AND PICKING UP RN LEFT INTO P385 PASS RS-HAMMARSDALE (WEBBER) DGE TOWARDS MPUMALANGA P PASSENGERS-TO UNIT 3 (C) STOP DROPPING AND PICKING PPING AND PICKING UP ME ROUTE.
		SOCIATION – LIMITED TO	RICTLY IN ACCORDANCE WITH AGRE 37 VEHICLES PER DAY.	EMENT WITH MPUMALANGA
	1.2 PINE	FOWN TAXI RANK TO HAN	MARSDALE INDUSTRIAL AREA.	
	TURN LE PICKING DROPPIN TO POLC DROPPIN INTERCH DROPPIN DROPPIN PICKING PICKING	FT INTO OLD MAIN RD PF UP PASSENGERS, TO MA IG AND PICKING UP PASS PONY DROPPING AND P IG AND PICKING UP PASS IG AND PICKING UP PASS IG AND PICKING UP PASS UP PASSENGERS, RETUI UP PASSENGERS AND R	AXI RANK, RIGHT HILL STREET THEN ROCEED AND TURN RIGHT INTO M13 F AYTIME, DROPPING AND PICKING UP F SENGERS, TO EMBERTON DROPPING PICKING UP PASSENGERS- JOINING N SENGERS, AND RETURN TO N3 AND P DROPPING AND PICKING UP PASSENG SENGERS, TURN LEFT TOWARDS HAM SENGERS, TURN LEFT TOWARDS HAM SENGERS, TURN RIGHT TO HAMMARS SENGERS, TURN RIGHT TO UMLABA V RN BACK TO PINETOWN ALONG THE S ETURN ALONG THE SAME ROUTE IN F	PASS KLOOF, DROOPING AND PASSENGERS, TO GILLITS AND PICKING UP PASSENGERS, 3 CLIFFDALE TAXI STOP PROCEED TO HAMMARSDALE BERS, TO WALLERS GARAGE, MARSDALE INDUSTRIAL AREA, BDALE SHOPPING CENTRE VILLAGE, DROPPING AND SAME ROUTE DROPPING AND REVERSE.
		TE TO BE OPERATED ST SOCIATION – LIMITED TO	RICTLY IN ACCORDANCE WITH AGRE 37 VEHICLES PER DAY.	EMENT WITH MPUMALANGA

		5	transport		GAZETTE
3			Department: Transport		LGKZNG19-2017- AUG
~	IN SUBJECT RULE SAN	1	Province of KwaZulu-Natal		REGION: ALL
1)	Applica	tion	Number: APP0091348	2)	Gazette Number: LGKZNG19-2017-AUG
3)	ID NO.	64062 ation:	S GASA 140634082 NQUTHU DISTRICT PIONEERS TAXI	4)	Applicant Address: PO BOX 436 NQUTHU KWA ZULU NATAL 3135
5)			APPLICABLE	6)	Existing Licence Holder Address: NOT APPLICABLE
7)	Туре о	fappl	ication: NEW OPERATING LICENCE	8)	Operating Licence Number: NOTAVAILABLE
9)	Vehicle	Туре	: MINIBUS	10)	1 X 15 (SEATED) + 0 (STANDING)
11)		-	ZINYATHI		
12.1	DUN BY I PIEI ALC ANE TAX PRC	IDEE PASS NAAR NG B D BAL I RAN DCEEI	ALONG VICTORIA STREET, INTO KAREL LA NEWCASTLE AND PROCEEDING THROUG STREET (R543) INTO AND ALONG R23 TO OTHA STREET, LOMBARD STREET, KROG FOUR TOWARDS HEIDELBERG, TURN RIGI	ANDM/ H VOL STANI STRE HT INT O GEF EASE F	
12.2			QUTU TAXI RANK INTO R34 TO BLOODRIVE D AS IN ROUTE 1 ABOVE.	R, BYI	PASSING UTRECHT, RIGHT INTO N11 AND
12.3					GH ESHOWE, PROCEED ALONG R66,RIGHT ER ALONG R102,PASSING THROUGH ED DIRECT TO DURBAN INTO R102 INTO TION AND PROCEED ALONG UMNGENI ROAD FT INTO MARKET STREET,RIGHT INTO SMITH TY AVENUE TAXI RANK AND RETURN ALONG TO ALBERT STREET,RIGHT INTO UMNGENI
12.4	KW	ALINI		BECO	IN 3ABOVE, UP TO NKWALINI ALONG R66 AT MES MAIN ROAD AND PROCEED DIRECT TO DUTE IN REVERSE.
12.5	SMI		REET INTO DUNDEE TAXI RANK AND RET		TO R33 INTO VICTORIA STREET, RIGHT INTO O NQUTHU ALONG THE FORWARD ROUTE IN
12.6			QUTHU TAXI RANK TO NONDWENI TAXI RA WARD ROUTE IN REVERSE.(PICKING UP A		ONG MAIN ROAD (P36-2 AND RETURN ALONG TTING DOWN PASSENGERS EN ROUTE.
12.7	ROA STR	D CF	OSSING WHICH IS R17, TURN LEFT INTO F	R34 AN	-4) AND PROCEED TO MONDLO - VRYHEID ND PROCEED INTO AND ALONG EAST TO VRYHEID TAXI RANK AND RETURN ALONG
12.8	R68 RIG	,TURI HT IN		A T-JL NTO U	INCTION FROM VRYHEID TO MELMOTH (R34) LUNDI TAXI RANK AND RETURN WITH SOME
12.9	THF PRC ROE ALC	OUG CEEI BOT,T NG T	URN LEFT INTO ILLING ROAD, AND PROCE HE FORWARDS ROUTE IN REVERSE) KAŔ INTO EDS T	EL LANDMAN STREET, JOINING R68 AND ALONG N11-2 TO LADYSMITH AT THE FIRST O ILLING ROAD TAXI RANK AND RETURN
12.1			QUTHU TAXI RANK INTO AND ALONG R68 A DYI QHUDENI AND RETURN TO NQUTHU W		



transport

Transport Province of KwaZulu-Natal GAZETTE LGKZNG19-2017-

AUG

REGION: ALL 12.11 FROM NQUTHU TAXI RANK PROCEED AS PER ROUTE 31 TO LADYSMITH. UPON ENTERING LAD TO PIETERMARITZBURG VIA DUNDEE VIA WHICH BECOMES R33/R68 VIA GLENCOE R1YSMITH TURN LEFT AT THE FIRST TRAFFIC LIGHT INTO AND ALONG R44 INTO P325 BECOMING P544, INTO R103 BYPASSING COLENSO INTO N3 AND PROCEED DIRECT TO PIETERMARITZBURG. ENTERING PIETERMARITZBURG LEFT INTO THE CHURCH STREET OFF-RAMP, RIGHT INTO CHURCH STREET AND PROCEEDS INTO THE APPROVED TAXI RANK OFF CHURCH STREET AND RETURN ALONG THE FORWARD ROUTE IN REVERSE. 12.12 FROM SIBONGILE ALONG L1993 INTO R68 AND PROCEED INTO NOUTHU TAXI RANK AND RETURN. 12.13 FROM MABULULWANE SUB TAXI RANK INTO AND ALONG D1297 INTO R68 AND PROCEED TO NOUTHU TAXI RANK AND RETURN. 12.14 FROM NQUTHU TAXI RANK INTO AND ALONG INTO AND ALONG P54 TO BLOOD RIVER,INTO R34 (P41),INTO R37,LEFT INTO N11 AND PROCEED TO NEWCASTLE,INTO ALLEN STREET AT THE LAST ROBOT TURN LEFT AND RIGHT TO NEWCASTLE TAXI RANK RETURN TO NOUTHU ALONG THE FORWARD ROUTE IN REVERSE. 12.15 FROM NQUTHU TO EMONDLO TAXI RANK ALONG P54, TURN OFF AT MASONDO CROSSING WHICH BECOMES R9 PICKING UP AND DROPPING OFF EN ROUTE AND RETURN ALONG THE FORWARD ROUTE IN REVERSE. 12 16 FROM NQUTHU INTO AND ALONG P54, TURN OFF AT MASONDO CROSSING WHICH BECOMES R9, PROCEED ALONG MONDLO/GOBINSIMBI WHICH BECOMES R14 AND PROCEED TO JUNCTION OF VRYHEID AND MELMOTH ROADS WHICH BECOMES R43 AND PROCEED TO UTRECHT STREET IN VRYHEID.AT THE FIRST ROBOT, TURN RIGHT AND SHORT LEFT VRYHEID TAXI RANK AND RETURN ALONG THE FORWARD ROUTE IN REVERSE. FROM KWAMBATHA TRADING STORE INTO AND ALONG D1347, RIGHT INTO P54 AND PROCEED TO 12.17 NOUTHU TAXI RANK AND RETURN ALONG THE FORWARD ROUTE IN REVERSE. FROM AUGUSTINE'S SCHOOL INTO AND ALONG D1361, RIGHT INTO R68 AND PROCEED TO NQUTHU 12.18 TAXI RANK AND RETURN ALONG THE FORWARD ROUTE IN RESERVE. 12.19 FROM SILUTSHANA SUB RANK INTO AND ALONG R68 TO NOUTHU TAXI RANK AND RETURN ALONG THE FORWARD ROUTE IN RESERVE FROM MABULULWANE SUB TAXI RANK INTO AND ALONG D1297 INTO R68 AND PROCEED TO NOUTHU 12 20 TAXI RANK AND RETURN. FROM HLATHI DAM SUB RANK INTO AND ALONG R68 TO NQUTHU TAXI RANK AND RETURN ALONG THE 12 21 FORWARD ROUTE IN RESERVE. 12.22 FROM ISANDLWANA SUB RANK INTO AND ALONG P58, TURN LEFT INTO R68 AND PROCEED TO NQUTHU TAXI RANK AND RETURN ALONG THE FORWARD ROUTE IN REVERSE. 12.23 FROM NOUTHU TAXI RANK INTO AND ALONG R68 TO FORT LOUIS, INTO AND ALONG P50-3 STRAIGHT TO NKANDLA TAXI RANK AND RETURN ALONG THE FORWARD ROUTE IN REVERSE. 12.24 FROM NCEPHENI SUB TAXI RANK INTO AND ALONG P58.TURN INTO R68 AND PROCEED TO NQUTHU TAXI RANK AND RETURN ALONG THE FORWARD ROUTE IN RESERVE. 12.25 FROM HLAZAKAZI SUB TAXI RANK INTO AND ALONG D1362, INTO R68 AND PROCEED TO NOUTHU TAXI RANK AND RETURN. 12.26 FROM MBOKODWE TO NQUTHU INTO AND ALONG L1992. INTO R68 PROCEED TO NQUTHU TAXI RANK AND RETURN. 12.27 FROM GRACE SUB RANK INTO AND ALONG P53 TO NOUTHU TAXI RANK AND RETURN. FROM GRACE SUB RANK, INTO AND ALONG P54, INTO R34, RIGHT INTO P251 AND PROCEED TO 12 28 NZIMANDE MINE AND RETURN. 12.29 FROM GRACE SUB RANK TO MONDLO ALONG P411 AND RETURN. FROM GRACE SUB RANK TO DUNDEE, INTO AND ALONG P54, LEFT INTO AND ALONG P34-2, INTO P33 12.30 INTO VICTORIA STREET, RIGHT INTO SMITH STREET, INTO THE DUNDEE TAXI RANK AND RETURN. FROM GRACE SUB RANK TO VRYHEID, INTO AND ALONG P54, RIGHT INTO AND ALONG P34-2, INTO 12.31 KERK -CHURCH STREET, TO THE VRYHEID TAXI RANK AND RETURN, FROM GRACE SUB RANK TO KINGSLEY, INTO AND ALONG P54 TO BLOODRIVER, LEFT INTO P34-2, INTO 12.32 P33, LEFT INTO KINGSLEY, INTO AN APPROVED TAXI RANK AND RETURN.

	transport Department: Transport Province of KwaZulu-Natal		GAZETTE LGKZNG19-2017- AUG REGION: ALL		
1)	Application Number: APP0091349	2)	Gazette Number: LGKZNG19-2017-AUG		
	Applicant: SB DLAMINI ID NO. 4804025277089 Association: ZAKHELE TAXI OWNERS ASSOCIATIO	4) DN	Applicant Address: P.O. BOX 11812 BRAEMER KWAZULU-NATAL		
			4202		
	Existing Licence Holder: NOT APPLICABLE ID NO. NOT APPLICABLE	6)	Existing Licence Holder Address: NOT APPLICABLE		
7)	Type of application: NEW OPERATING LICENCE	8)	Operating Licence Number: NOTAVAILABLE		
9)	Vehicle Type: MINIBUS	10)	1 X 15 (SEATED) + 0 (STANDING)		
11)	Region: UGU-OGWINI				
12.1	FROM APPROVED TAXI RANK AT KENTERTO AL BHOBHOBAO, MPONDO AND SIJAHILI, INTO AN FROM UMZINTO TAXI RANK RETURN TO R612, I RANK ALONG THE FORWARD ROUTE IN REVER	D ALONG I	R612 TO UMZINTO TAXI RANK.		
	FROM APPROVED TAXI RANK IN KENTERTON D RETURN ALONG THE FORWARD, ROUTE IN REV		T INTO R612 TO UMZINTO TAXI RANK AND		
	FROM APPROVED TAXI RANK AT KENTERTON A RETURN ALONG THE, FORWARD ROUTE IN RE		91, INTO R612 TO UMZINTO TAXI RANK AND		
	FROM APPROVED TAXI RANK AT KENTERTON A RETURN ALONG THE, FORWARD ROUTE IN RE		07, INTO R612 TO UMZINTO TAXI RANK AND		
12.2	2 KENTERTON - DURBAN.				
	2. FROM APPROVED TAXI RANK AT KENTERTON ALONG ANY OF THE ROUTES IN 1 UP TO THE R612 TO UMZINTO TAXI RANK (DROPPING OFF ONLY) AND RETURN TO R612, LEFT INTO THE R102 AND PROCEED TO THE GJ CROOKS HOSPITAL AT SCOTTSBURGH (DROPPING OFF ONLY), PROCEED ALONG R102, LEFT INTO D188, RIGHT INTO N2 AND PROCEED DIRECT TO DURBAN, ALONG THE N2, WHICH BECOMES THE N4 FREEWAY, LEFT INTO MOORE ROAD, RIGHT INTO WARWICK AVENUE AND PROCEED TO RANK 292/4 OFF WARWICK AVENUE AND RETURN ALONG WARWICK AVENUE, RIGHT INTO ALICE STREET, RIGHT INTO MARKET STREET, PROCEED DIRECT INTO THE M4, RETURN ALONG THE FORWARD ROUTE IN REVERSE.				
12.3	3 FROM APPROVED TAXI RANK IN KENTERTON, I RANK AND RETURN ALONG THE FORWARD RO				
12.4	FROM APPROVED TAXI RANK AT KENTERTON / AND KWA MHLONGO, TURN INTO D336, PASS T UP AND SETTING DOWN IS SUBJECT TO COND PROCEED TO IFAFA GATEAPPROVED TAXI RAN FORWARD ROUTE IN REVERSE	THROUGH ITION 5), P	ENDLINI EBOVU AND ETIYENI (PICK ROCEED ALONG D336, TURN LEFT INTO R612,		

	transport Department: Transport Province of KwaZulu-Natal		GAZETTE LGKZNG19-2017- AUG REGION: ALL		
1)	Application Number: APP0091352	2)	Gazette Number: LGKZNG19-2017-AUG		
3)	Applicant: SH NTULI ID NO. 5612085594080 Association: NQUTHU DISTRICT PIONEERS TAXI ASSOC.	4)	Applicant Address: PO BOX 5376 NEWCASTLE 2190		
5)	Existing Licence Holder: NOT APPLICABLE ID NO. NOT APPLICABLE	6)	Existing Licence Holder Address: NOT APPLICABLE		
7)	7) Type of application: NEW OPERATING LICENCE 8) Operating Licence Number: NOTAVAILABI				
9)	Vehicle Type: MINIBUS	10)	1 X 15 (SEATED) + 0 (STANDING)		
11)	Region: UMZINYATHI				
12.1	FROM NQUTHU TAXI RANK R66 PROCEED TO MNY DUNDEE ALONG VICTORIA STREET, INTO KAREL L BY PASS NEWCASTLE AND PROCEEDING THROUG PIENAAR STREET (R543) INTO AND ALONG R23 TO ALONG BOTHA STREET, LOMBARD STREET, KROG AND BALFOUR TOWARDS HEIDELBERG, TURN RIG TAXI RANK AND PROCEED INTO AND ALONG N17 T PROCEED DIRECT TO M2 INTO AND ALONG N12, PI RETURN INTO NQUTHU ALONG THE FORWARD RO	ANDM H VOI STAN STRE HT IN O GEI EASE	IAN, JOINING R68, RIGHT INTO AND LONG N11, LKRUST ALONG JOUBERT STREET INTO DAN IDERTON, PASSING THROUGH STANDERTON, EET INTO R23 BY PASSING GREYLINGSTAD TO N3, PROCEED DIRECT INTO VOSLOORUS RMISTON TAXI RANK, OFF LOADING ONLY AND ROAD INTO BARA CITY TAXI RANK AND		
12.2	FROM NQUTU TAXI RANK INTO R34 TO BLOODRIVE PROCEED AS IN ROUTE 1 ABOVE.	ER, BY	PASSING UTRECHT, RIGHT INTO N11 AND		
12.3	FROM NQUTHU TAXI RANK INTO AND ALONG R68 T THROUGH MELMOTH, RIGHT INTO R66 PASSING TI INTO R102 TO NGINGINDLOVU AND PROCEED TO S STANGER AND TO N2, RIGHT INTO R1020/N2 AND P UMNGENI ROAD (R102) SETTING DOWN AT DURBA INTO SOLDIERS WAY, RIGHT INTO LEOPOLD STRE STREET, RIGHT INTO WARWICK AVENUE, INTO UNI WARWICK AVENUE, RIGHT INTO ALICE STREET, LE ROAD AND RETURN TO NQUTHU ALONG THE FORM	HROU STANG ROCE N STA ET, LE VERSI ET IN	IGH ESHOWE, PROCEED ALONG R66,RIGHT GER ALONG R102,PASSING THROUGH EED DIRECT TO DURBAN INTO R102 INTO ATION AND PROCEED ALONG UMNGENI ROAD EFT INTO MARKET STREET,RIGHT INTO SMITH HTY AVENUE TAXI RANK AND RETURN ALONG ITO ALBERT STREET,RIGHT INTO UMNGENI		
12.4	FROM NQUTHU TAXI RANK ALONG THE SAME ROU KWALINI TURN LEFT INTO AND ALONG R34,WHICH EMPANGENI TAXI RANK AND RETURN THE FORWA	BECC	DMES MAIN ROAD AND PROCEED DIRECT TO		
12.5	FROM NQUTHU TAXI RANK, INTO P36/2 INTO R68,L SMITH STREET INTO DUNDEE TAXI RANK AND RET REVERSE.				
12.6	FROM NQUTHU TAXI RANK TO NONDWENI TAXI RA THE FORWARD ROUTE IN REVERSE.(PICKING UP A				
12.7	FROM NONDWENI INTO ALONG P63-2,LEFT INTO R ROAD CROSSING WHICH IS R17, TURN LEFT INTO STREET,LEFT INTO CHURCH STREET AND TURN LI FORWARD ROUTE IN RESERVE.	R34 AI	ND PROCEED INTO AND ALONG EAST		
12.8	FROM NQUTHU TAXI RANK TO ULUNDI TAXI RANK R68,TURN LEFT TO GRAVEL ROAD P432 DOWN TO RIGHT INTO AND R34,LEFT INTO AND ALONG R66 I PASSENGERS ALONG THE FORWARD ROUTE IN R	A T-JI NTO U	UNCTION FROM VRYHEID TO MELMOTH (R34) JLUNDI TAXI RANK AND RETURN WITH SOME		
12.9	FROM NQUTHU TAXI RANK,INTO AND ALONG P36/1 THROUGH DUNDEE ALONG VICTORIA STREET,INTU PROCEED ALONG R68,BYPASSING GLENCOE.LEFT ROBOT,TURN LEFT INTO ILLING ROAD,AND PROCE ALONG THE FORWARDS ROUTE IN REVERSE) KAR INTO	REL LANDMAN STREET, JOINING R68 AND ALONG N11-2 TO LADYSMITH.AT THE FIRST		



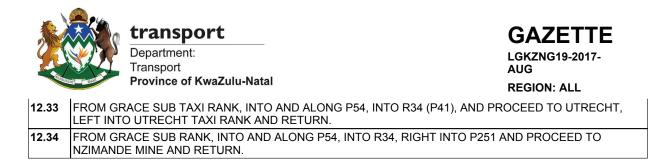
transport
Department:

Transport Province of KwaZulu-Natal



LGKZNG19-2017-AUG REGION: ALL

12.10	FROM NOUTHU TAXI RANK PROCEED AS PER ROUTE 31 TO LADYSMITH. UPON ENTERING LAD TO PIETERMARITZBURG VIA DUNDEE VIA WHICH BECOMES R33/R68 VIA GLENCOE R1YSMITH TURN LEFT AT THE FIRST TRAFFIC LIGHT INTO AND ALONG R44 INTO P325 BECOMING P544,INTO R103 BYPASSING COLENSO INTO N3 AND PROCEED DIRECT TO PIETERMARITZBURG. ENTERING PIETERMARITZBURG LEFT INTO THE CHURCH STREET OFF-RAMP, RIGHT INTO CHURCH STREET AND PROCEEDS INTO THE APPROVED TAXI RANK OFF CHURCH STREET AND RETURN ALONG THE FORWARD ROUTE IN REVERSE.
12.11	FROM NQUTHU TAXI RANK INTO AND ALONG R68 AND AND TURN RIGHT INTO P16/3 TO P32 KWABALOYI QHUDENI AND RETURN TO NQUTHU WITH ALONG THE FOWARD ROUTE IN REVERSE.
12.12	FROM SIBONGILE ALONG L1993 INTO R68 AND PROCEED INTO NQUTHU TAXI RANK AND RETURN.
12.13	FROM MABULULWANE SUB TAXI RANK INTO AND ALONG D1297 INTO R68 AND PROCEED TO NQUTHU TAXI RANK AND RETURN.
12.14	FROM NQUTHU TAXI RANK INTO AND ALONG INTO AND ALONG P54 TO BLOOD RIVER,INTO R34 (P41),INTO R37,LEFT INTO N11 AND PROCEED TO NEWCASTLE,INTO ALLEN STREET AT THE LAST ROBOT TURN LEFT AND RIGHT TO NEWCASTLE TAXI RANK RETURN TO NQUTHU ALONG THE FORWARD ROUTE IN REVERSE.
12.15	FROM NQUTHU TO EMONDLO TAXI RANK ALONG P54,TURN OFF AT MASONDO CROSSING WHICH BECOMES R9 PICKING UP AND DROPPING OFF EN ROUTE AND RETURN ALONG THE FORWARD ROUTE IN REVERSE.
12.16	FROM NQUTHU INTO AND ALONG P54,TURN OFF AT MASONDO CROSSING WHICH BECOMES R9,PROCEED ALONG MONDLO/GOBINSIMBI WHICH BECOMES R14 AND PROCEED TO JUNCTION OF VRYHEID AND MELMOTH ROADS WHICH BECOMES R43 AND PROCEED TO UTRECHT STREET IN VRYHEID.AT THE FIRST ROBOT, TURN RIGHT AND SHORT LEFT VRYHEID TAXI RANK AND RETURN ALONG THE FORWARD ROUTE IN REVERSE.
12.17	FROM KWAMBATHA TRADING STORE INTO AND ALONG D1347,RIGHT INTO P54 AND PROCEED TO NQUTHU TAXI RANK AND RETURN ALONG THE FORWARD ROUTE IN REVERSE.
12.18	FROM AUGUSTINE'S SCHOOL INTO AND ALONG D1361,RIGHT INTO R68 AND PROCEED TO NQUTHU TAXI RANK AND RETURN ALONG THE FORWARD ROUTE IN RESERVE.
12.19	FROM SILUTSHANA SUB RANK INTO AND ALONG R68 TO NQUTHU TAXI RANK AND RETURN ALONG THE FORWARD ROUTE IN RESERVE
12.20	FROM MABULULWANE SUB TAXI RANK INTO AND ALONG D1297 INTO R68 AND PROCEED TO NQUTHU TAXI RANK AND RETURN.
12.21	FROM HLATHI DAM SUB RANK INTO AND ALONG R68 TO NQUTHU TAXI RANK AND RETURN ALONG THE FORWARD ROUTE IN RESERVE.
12.22	FROM ISANDLWANA SUB RANK INTO AND ALONG P58,TURN LEFT INTO R68 AND PROCEED TO NQUTHU TAXI RANK AND RETURN ALONG THE FORWARD ROUTE IN REVERSE.
12.23	FROM NQUTHU TAXI RANK INTO AND ALONG R68 TO FORT LOUIS,INTO AND ALONG P50-3 STRAIGHT TO NKANDLA TAXI RANK AND RETURN ALONG THE FORWARD ROUTE IN REVERSE.
12.24	FROM NCEPHENI SUB TAXI RANK INTO AND ALONG P58,TURN INTO R68 AND PROCEED TO NQUTHU TAXI RANK AND RETURN ALONG THE FORWARD ROUTE IN RESERVE.
12.25	FROM HLAZAKAZI SUB TAXI RANK INTO AND ALONG D1362, INTO R68 AND PROCEED TO NQUTHU TAXI RANK AND RETURN.
12.26	FROM MBOKODWE TO NQUTHU INTO AND ALONG L1992, INTO R68 PROCEED TO NQUTHU TAXI RANK AND RETURN.
12.27	FROM GRACE SUB RANK INTO AND ALONG P53 TO NQUTHU TAXI RANK AND RETURN.
12.28	FROM GRACE SUB RANK, INTO AND ALONG P54, INTO R34, RIGHT INTO P251 AND PROCEED TO NZIMANDE MINE AND RETURN.
12.29	FROM GRACE SUB RANK TO MONDLO ALONG P411 AND RETURN.
12.30	FROM GRACE SUB RANK TO DUNDEE, INTO AND ALONG P54, LEFT INTO AND ALONG P34-2, INTO P33 INTO VICTORIA STREET, RIGHT INTO SMITH STREET, INTO THE DUNDEE TAXI RANK AND RETURN.
12.31	FROM GRACE SUB RANK TO VRYHEID, INTO AND ALONG P54, RIGHT INTO AND ALONG P34-2, INTO KERK –CHURCH STREET, TO THE VRYHEID TAXI RANK AND RETURN,
12.32	FROM GRACE SUB RANK TO KINGSLEY, INTO AND ALONG P54 TO BLOODRIVER, LEFT INTO P34-2, INTO P33, LEFT INTO KINGSLEY, INTO AN APPROVED TAXI RANK AND RETURN.



			transport Department: Transport Province of KwaZulu-Natal		GAZETTE LGKZNG19-2017- AUG REGION: ALL
1)	Арр	plication N	Number: APP0083892	2)	Gazette Number: LGKZNG19-2017-AUG
3)	ID N	NO . 48042	J NTOMBELA 50298081 KWANGWANASE TAXI ASSOCIATION	4)	Applicant Address: PO BOX 494 KWANGWANASE 3973
5)			nce Holder: NOT APPLICABLE APPLICABLE	6)	Existing Licence Holder Address: NOT APPLICABLE
7)	Тур	oe of appli	ication: ADD AUTHORISATIONS/ROUTES	8)	Operating Licence Number: LGKZN0603000313
9)	Veh	hicle Type	: MINIBUS	10)	1 X 15 (SEATED) + 0 (STANDING)
11)	Reg	gion: UMK	(HANYAKUDE		
12.1	FROM KWANGWANASE WE TAKE R22/5 WEST ROAD PASS PHELINDABA CYCLE, PROCEED STRAIGHT TO R522/5 PASS SKHEMELELE TO MAKWAKWA BOOM GATE STRAIGHT TO BHAMBANANA TO JOZINI DAM, PROCEED STRAIGHT TO NKONKONI AND RIGHT TO N2, NORTH PASS PHONGOLA PASS TSHEJUBA HOSPITAL, PASS ERMELO WE PROCEED TO R17 BETHAL PASS TRICHARD VIA KING ROSE LESLEY, PASS SPRINGS, PASS BENONI VIA GERMISTON WE TAKE COMMERCIAL STREET STRAIGHT, TURN TO WALMARUS STREET, TURN TO WANDERES STREET TO THE PARK CITY TAXI RANK NO.1 AND RETURN using THE SAME ROUTE.				
12.2					E, PASS MAKWAKWA, PASS BHAMBANANA, INTO N2 SOUTH, DRIVE 12KM, TURN LEFT
12.3	3 FROM KWANGWANASE TAXI RANK WE TAKE R22/5 WEST ROAD, PASS ZANGOMENI, KWA- NONDWAYIZA, PASS PHELINDABA CYCLE, TURN LEFT TO R22/0, PASS KOFI PRIMARY, VILANCE NSALAMANGA HIGH SCHOOL, PASS EGAGASINI, NGUTSHANA, LEFT TO D1849 STRAIGHT TO D1849, PASS MAKATSINI, MAPHOYISENI, EMTHUZINI, PASS HLAHLAMBA STRAIGHT TO CHITHIMUZI AND MANZENGWENYA PRIMARY SCHOOL AND DIRECT AND RETURN USING THE SAME ROUTE				
12.4		THE SEA TO KWAP	HIGH SCHOOL NEAR BORDER RIGHT TO S	SOKA H TEN	ERN / NORTH LALA LODGE, PASS STAR OF LEZANGOMA, TURN LEFT ROAD NO NUMBER IPLE AND MTHWETHWA OLD SHOP, STRAIGHT N THE SAME ROUTE
12.5		NONDWA	/ANGWANASE TAXI RANK WE TAKE R22/5 YIZA, PASS PHELINDABA CYCLE, PROCEE ND SKHEMELELE AND RETURN TO THE S	D STR	RAIGHT TO R522/5, PASS SCABAZINI, PASS

		transport Department: Transport Province of KwaZulu-Natal		GAZETTE LGKZNG19-2017- AUG REGION: ALL
1)	Application I	Number: APP0086708	2)	Gazette Number: LGKZNG19-2017-AUG
3)	ID NO. 48042	J NTOMBELA 250298081 KWANGWANASE TAXI ASSOCIATION	4)	Applicant Address: PO BOX 494 KWANGWANASE 3973
5)	Existing Lice ID NO. NOT A	ence Holder: NOT APPLICABLE APPLICABLE	6)	Existing Licence Holder Address: NOT APPLICABLE
7)	Type of appl	ication: ADD AUTHORISATIONS/ROUTES	8)	Operating Licence Number: LKNKZN0155584
9)	Vehicle Type	: NOT AVAILABLE	10)	1 X 15 (SEATED) + 0 (STANDING)
11)	Region: UMK	KHANYAKUDE		
12.1	1 FROM KWANGWANASE WE TAKE R22/5 WEST ROAD, STRAIGHT TO PHELINDABA CYCLE, TURN LEFT TO R22, PASS NGUTSHANE, PASS MSELENI, MBAZWANA, PASS LOWER MKUZE, MDUKU, PASS HLUHLUWE, STRAIGHT TO WEST ROAD, TURN LEFT TO N2, SOUTH PASS MFEKAYI, MTUBATUBA, PASS MBONAMBI, TO MANDENI AND ONLY DROP PASSENGERS, PASS STANGER TAXI RANK, EMPANGENI, MAHARINI, GINGINDLOVU, STANGER ROAD TO DURBAN, MHLANGA TO THE ROBOD NEAR CASINO, WE TAKE ARGUI STREET, WE PASS TRAIN BRIDGE, TURN LEFT R102, MNGENI ROAD, PASS DURBAN STATION TO THE YMCA TAXI AND RETURN USING THE SAME ROUTE.			
12.2				NGOLA RIVER, PASS MALWALWA BOOM GATE NI PASS NKOKONI, TURN LEFT TO N2 SOUTH, PASS HLUHLUWE, PASS MTUBA, VIA URN RIGHT TO R102, WE GO STRAIGHT TO
12.3	TAKE R52 TURN INT	22/5 WEST, PASS SCABAZINI, PASS SKHEM	/ELEL LEFT	^T ROAD, STRAIGHT TO PHELINDABA CYCLE, E, PASS MAKWAKWA, PASS BHAMBANANA, INTO N2 SOUTH, DRIVE 12KM, TURN LEFT UTE.
12.4	R522/5 ST STRAIGH	RAIGHT TO SCABAZINI, PASS SKHEMELE	LE PA	ROAD, PASS PHELINDABA CYCLE, WE TAKE SS MAKWAKWA, BHAMBANANA AND PROCEED O INGWAVUMA TAXI RANK AND RETURN TO
12.5	STRAIGH		NA, M	^T ROAD, PASS PHELINDABA CYCLE, PROCEED TIKINI, SKHEMELELE, TURN TO D1894, PASS TURN USING THE SAME ROUTE
12.6	LEFT TO	R22/0, PASS NSALAMANGA HIGH SCHOOL	VIA G	ROAD, VIA PHELINDABA CYCLE, RETURN ENERAL OR EGAGASINI, NGUTSHANA PASS DIRECT AND RETURN ON THE SAME ROUTE
12.7	TO R522/5 DAM, PRO TSHEJUB LESLEY, I TURN TO	5 PASS SKHEMELELE TO MAKWAKWA BOO DCEED STRAIGHT TO NKONKONI AND RIG A HOSPITAL, PASS ERMELO WE PROCEEI PASS SPRINGS, PASS BENONI VIA GERMIS	om ga ht tc d to f ston	S PHELINDABA CYCLE, PROCEED STRAIGHT ATE STRAIGHT TO BHAMBANANA TO JOZINI 0 N2, NORTH PASS PHONGOLA PASS R17 BETHAL PASS TRICHARD VIA KING ROSE WE TAKE COMMERCIAL STREET STRAIGHT, REET TO THE PARK CITY TAXI RANK NO.1 AND

			transport Department: Transport Province of KwaZulu-Natal		GAZETTE LGKZNG19-2017- AUG REGION: ALL
1)	Ap	plication N	Jumber: APP0088361	2)	Gazette Number: LGKZNG19-2017-AUG
3)	Ap ID I As	plicant: M NO . 62111	P MDLETSHE 65810083 UPPER HLABISA TAXI OWNERS	4)	Applicant Address: PO BOX 17102 HLABISA
	AS.	SUCIATIO	N		3937
5)			nce Holder: NOT APPLICABLE APPLICABLE	6)	Existing Licence Holder Address: NOT APPLICABLE
7)	Тур	pe of appli	cation: ADD AUTHORISATIONS/ROUTES	8)	Operating Licence Number: LGKZN0603000134
9)	Vel	hicle Type	: MINIBUS	10)	1 X 14 (SEATED) + 0 (STANDING)
11)	Re	gion: UMK	HANYAKUDE		
12.1	2.1 FROM HLABISA TAXI RANK TURN RIGHT ON TO R-618, PROCEED STRAIGHT AND TURN RIGHT ON TO D-2055 PROCEED STRAIGHT AND TURN RIGHT ON TO L-1752, PROCEED STRAIGHT UNTIL YOU REACH A DEAD END, THEN MAKE A U TURN, PROCEED STRAIGHT AND TURN RIGHT ON TO D-2055 PROCEED STRAIGHT AND TURN RIGHT ONTO L-2373 PROCEED STRAIGHT AND TURN RIGHT ONTO L2373 PROCEED STRAIGHT AND TURN RIGHT UNTIL YOU REACH A DEAD END AND THEN MAKE A U TURN THEN GO BACK ON THE SAME ROUTE BACK TO HLABISA TAXI RANK. WHILE PICKING UP AND DROPPING OFF PASSENGERS ALONG THE WAY.				
12.2		BUXEDEN		PING A	OCEED STRAIGHT UNTIL YOU REACH ND THEN YOU MAKE A U TURN AT BUXEDEN E PICKING AND DROPPING ALONG THE WAY.
12.3		L-706, PR AND PRO DEAD ENI	OCEED STRAIGHT UNTIL YOU REACH A DE CEED STRAIGHT, TURN LEFT ONTO D-2460	EAD E 0 ANC EN TU	OCEED STRAIGHT, THEN TURN RIGHT ONTO ND THEN RETURN ONTO R-618 THEN RIGHT PROCEED STRAIGHT UNTIL YOU REACH A JRN RIGHT TO HLABISA TAXI RANK ON THE ERS ALONG THE WAY.
12.4		CIRCLE, S STRAIGH AND MAK	HORT LEFT TURN ONTO P-451 PROCEED	STRA TRAIG BISA T	
12.5					
12.6		R618 PRC RIGHT ON UTRECHT N11 PROC ONTO R-2 NO PICK I JOHANNE M2 PROC STREET,	DEEED STRAIGHT THEN TURN LEFT ONTO NTO R-33 AT BLOOD RIVER THEN TURN RIG AND NEWCASTLE (NO PICK AND DROP W CEED STRAIGHT ONTO VOLKRUST (REFES PROCEED STRAIGHT TO STANDERTON, JPS AND PROCEED STRAIGHT, THEN RIG SBURG AND PASS BOKSBURG, VOSLORU EED STRAIGHT ALONG M2, THEN TURN LE	R-69 GHT C /ILL B HMEI HEID HT ON IS DR FT O PROC	E MADE). AT NEWCASTLE TURN RIGHT ONTO NT POINT) NO PICK UP. THEN TURN RIGHT ENBURG AND BALFOUR (DROP CAN BE MADE) ITO N3 PROCEED STRAIGHT TO OP CAN BE MADE AND THEN TURN LEFT ONTO NTO RISSIK STREET ONTO WOLMARANS EED STRAIGHT AND ENTER PARK CITY MAIN

		transport Department: Transport Province of KwaZulu-Nata	1	GAZETTE LGKZNG19-2017- AUG REGION: ALL
12.7	HIGHWAY RETIEF P PROCEEL STRAIGH PROCEEL ON TO DE PROCEEL	V BRIDGE JOIN N2 PROCEE ROCEED STRAIGHT ERME D STRAIGHT THEN TURN R T, TURN RIGHT ON TO N3 D STRAIGHT, TURN RIGHT EVILLIERS STREET PROCE	LO, BETHAL, TRICHARDT, KINNF IGHT AT GOLF SPORT ON TO N PROCEED STRAIGHT, THEN TUR ON TO HARRISON STREET PRO ED STRAIGHT THEN TURN LEFT	ND PRÓCEED STRAIGHT PASS PIET ROSS JOIN N2 AND LEANDRA, 17 PASS SPRINGS PROCEED RN LEFT ON TO ROCKEY STREET CEED STRAIGHT THEN TURN LEFT
12.8	735, PRO DEAD EN PROCEEL REACH A STRAIGH	CEED STRAIGHT AND TUR D THEN MAKE A U-TURN A D STRAIGHT ONTO P-735 T DEAD END AND MAKE A U T UNTIL YOU REACH L-112	N RIGHT ON TO L-1742 PROCEE ND THEN RETURN BACK TO P-7 URN RIGHT ONTO L-104 AND PR -TURN AND RETURN TO P-735 T	ROCEED STRAIGHT UNTIL YOU HEN TURN RIGHT PROCEED ETURN TO HLABISA TAXI RANK ON
12.9	From Hlab right onto route, turn and then r dead end onto Etshe same rout back on th a dead en	L2640, proceed straight until right onto D1907 proceed st nake a U turn. Go back on th and then make a U turn, go b eni area. Proceed straight unt e. Turn left onto D1907. Proc e same route and join onto L	you reach a dead end and then ma raight and turn right onto L667. Pro e same route then turn right onto L ack on the same route, turn left on il you reach a dead end and then n eed straight until you reach a dead 703, proceed straight and turn left back on the same route, back to H	nto D1907. Proceed straight and turn ake U turn then go back on the same ceed straight until you reach a dead end 2927, proceed straight until you reach a to D1907. Proceed straight then turn left nake a U turn, and then go back on the end and then make a U turn then go L2916. Proceed straight until you reach flabisa taxi rank, while picking up and
12.10	From Hlab turn left ar until you re end and m dead end	nd make a short right turn ont each a dead end and make a nake a U turn then go back on and make a U turn then go b	R618 and make a short right turn. F o L704, proceed straight until you t short left turn to KwaMnqwana. Pr n the same route. Turn left onto L70	Proceed straight to four way stop, then urn left onto L1992. Proceed straight oceed straight until you reach a dead 04, proceed straight until you reach a to L2925 and proceed straight until you passengers along the way.

	transport Department: Transport Province of KwaZulu-Natal		GAZETTE LGKZNG19-2017- AUG REGION: ALL
1) 3)	Application Number: APP0088362 Applicant: MP MDLETSHE ID NO. 6211165810083 Association: UPPER HLABISA TAXI OWNERS ASSOCIATION	2) 4)	Gazette Number: LGKZNG19-2017-AUG Applicant Address: PO BOX 17102 HLABISA 3937
5)	Existing Licence Holder: NOT APPLICABLE ID NO. NOT APPLICABLE	6)	Existing Licence Holder Address: NOT APPLICABLE
7)	Type of application: ADD AUTHORISATIONS/ROUT	ES 8)	Operating Licence Number: LGKZN0603000029
9)	Vehicle Type: MINIBUS	10)	1 X 15 (SEATED) + 0 (STANDING)
11)	Region: UMKHANYAKUDE		
12.1	I FROM HLABISA TAXI RANK TURN RIGHT ON TO 2055 PROCEED STRAIGHT AND TURN RIGHT O DEAD END, THEN MAKE A U TURN, PROCEED S STRAIGHT AND TURN RIGHT ONTO L-2373 PRO PROCEED STRAIGHT UNTIL YOU REACH A DEA THE SAME ROUTE BACK TO HLABISA TAXI RAN PASSENGERS ALONG THE WAY.	N TO L-175 STRAIGHT CEED STF D END AN	52, PROCEED STRAIGHT UNTIL YOU REACH A AND TURN RIGHT ON TO D-2055 PROCEED RAIGHT AND TURN RIGHT ONTO L2373 D THEN MAKE A U TURN THEN GO BACK ON
12.2	2 FROM HLABISA TAXI RANK TURN RIGHT ON TO BUXEDEN ON THE ROAD YOU PICKING AND DF TO GO BACK TO HLABISA TAXI RANK ON HE SA	ROPPING A	ND THEN YOU MAKE A U TURN AT BUXEDEN
12.3	FROM HLABISA TAXI RANK TURN RIGHT ON TO CIRCLE, SHORT LEFT TURN ONTO P-451 PROC STRAIGHT, TURN RIGHT ONTO L-1326, PROCEE AND MAKE A U TURN PROCEED STRAIGHT TO PICKING AND DROPPING PASSENGERS ALONG	EED STRA ED STRAIG HLABISA T	IGHT, TURN RIGHT ONTO D-1905 PROCEED HT UNTIL YOU REACH A DEAD END ROAD AXI RANK ONTO THE SAME ROUTE AND
12.4	FROM HLABISA TAXI RANK TURN LEFT ON TO F CIRCLE SHORT LEFT TURN ON TO P-451 PROC STRAIGHT AND TURN RIGHT ONTO L-1729 PRO PROCEED STRAIGHT UNTIL YOU REACH A DEA SAME ROUTE AND TURN LEFT ON TO D-1905 P PROCEED STRAIGHT UNTIL YOU REACH A DEA SAME ROUTE AND TURN RIGHT JOIN P-475 PRI PROCEED STRAIGHT UP TO HLUHLUWE TAXI F THE SAME ROUTE WHILE PICKING AND DROPF	EED STRA CEED STF D END RC ROCEED S D END RC OCEED ST RANK AND	IGHT TURN RIGHT ONTO D-1905 PROCEED RAIGHT AND TURN LEFT ON TO L-1993 AD AND MAKE A U-TURN PROCEED ON THE STRAIGHT, TURN RIGHT AND JOIN D-1923 AD AND MAKE A U-TURN PROCEED ON THE RAIGHT, TURN LEFT AND JOIN P-453 RETURN BACK TO HLABISA TAXI RANK ON
12.5	FROM HLABISA TAXI RANK TURN LEFT ONTO F R618 PROCEED STRAIGHT THEN TURN LEFT O RIGHT ONTO R-33 AT BLOOD RIVER THEN TUR UTRECHT AND NEWCASTLE (NO PICK AND DRO N11 PROCEED STRAIGHT ONTO VOLKRUST (RI ONTO R-25 PROCEED STRAIGHT TO STANDER NO PICK UPS AND PROCEED STRAIGHT, THEN	18 PROC NTO R-69 N RIGHT C DP WILL B EFESHMEI TON, HEID RIGHT ON ORUS DR RN LEFT OI EET PROC	EED STRAIGHT PASS NONGOMA STILL ONTO PROCEED STRAIGHT PASS VRYHEID, TURN INTO R-34 PROCEED STRAIGHT PASS E MADE). AT NEWCASTLE TURN RIGHT ONTO NT POINT) NO PICK UP. THEN TURN RIGHT ENBURG AND BALFOUR (DROP CAN BE MADE) ITO N3 PROCEED STRAIGHT TO DP CAN BE MADE AND THEN TURN LEFT ONTO NTO RISSIK STREET ONTO WOLMARANS EED STRAIGHT AND ENTER PARK CITY MAIN
12.6	FROM HLABISA TAXI RANK TURN RIGHT ONTO HIGHWAY BRIDGE JOIN N2 PROCEED STRAIGH RETIEF PROCEED STRAIGHT ERMELO, BETHAI PROCEED STRAIGHT THEN TURN RIGHT AT GO STRAIGHT, TURN RIGHT ON TO N3 PROCEED S PROCEED STRAIGHT, TURN RIGHT ON TO HAR ON TO DEVILLIERS STREET PROCEED STRAIG PROCEED STRAIGHT AND ENTER PARK CITY M USING THE SAME ROUTE	IT PASS PO _, TRICHAP DLF SPOR STRAIGHT, RISON ST HT THEN 1	ONGOLA AND PROCEED STRAIGHT PASS PIET RDT, KINNROSS JOIN N2 AND LEANDRA, TON TO N17 PASS SPRINGS PROCEED THEN TURN LEFT ON TO ROCKEY STREET REET PROCEED STRAIGHT THEN TURN LEFT TURN LEFT ON TO WANDERERS STREET

	transport Department: Transport Province of KwaZulu-Natal	GAZETTE LGKZNG19-2017- AUG REGION: ALL
12.7	735, PROCEED STRAIGHT AND TURN RIGH DEAD END THEN MAKE A U-TURN AND THE PROCEED STRAIGHT ONTO P-735 TURN RI REACH A DEAD END AND MAKE A U-TURN	N TO R-618 PROCEED STRAIGHT AND TURN RIGHT ON TO P- T ON TO L-1742 PROCEED STRAIGHT UNTIL YOU REACH A N RETURN BACK TO P-735 THEN TURN RIGHT AND GHT ONTO L-104 AND PROCEED STRAIGHT UNTIL YOU AND RETURN TO P-735 THEN TURN RIGHT PROCEED MAKE A U-TURN AND RETURN TO HLABISA TAXI RANK ON OPPING PASSENGERS ALONG THE WAY.
12.8	turn left and make a short right turn onto L704, until you reach a dead end and make a short le end and make a U turn then go back on the sau dead end and make a U turn then go back on th	d make a short right turn. Proceed straight to four way stop, then proceed straight until you turn left onto L1992. Proceed straight ft turn to KwaMnqwana. Proceed straight until you reach a dead ne route. Turn left onto L704, proceed straight until you reach a ne same route. Turn left onto L2925 and proceed straight until you picking up and dropping off passengers along the way.
12.9	right onto L2640, proceed straight until you rearoute, turn right onto D1907 proceed straight ar and then make a U turn. Go back on the same dead end and then make a U turn, go back on the onto Etsheni area. Proceed straight until you re same route. Turn left onto D1907. Proceed strai back on the same route and join onto L703, proc	eed straight then turn left onto D1907. Proceed straight and turn ch a dead end and then make U turn then go back on the same id turn right onto L667. Proceed straight until you reach a dead end route then turn right onto L2927, proceed straight until you reach a he same route, turn left onto D1907. Proceed straight then turn left ach a dead end and then make a U turn, and then go back on the ight until you reach a dead end and then make a U turn then go ceed straight and turn left L2916. Proceed straight until you reach n the same route, back to Hlabisa taxi rank, while picking up and
12.10	L-706, PROCEED STRAIGHT UNTIL YOU REAND PROCEED STRAIGHT, TURN LEFT ON	I TO R-618 PROCEED STRAIGHT, THEN TURN RIGHT ONTO ACH A DEAD END THEN RETURN ONTO R-618 THEN RIGHT TO D-2460 AND PROCEED STRAIGHT UNTIL YOU REACH A R-618 THEN TURN RIGHT TO HLABISA TAXI RANK ON THE NG PASSENGERS ALONG THE WAY.

			transport Department: Transport Province of KwaZulu-Natal		GAZETTE LGKZNG19-2017- AUG REGION: ALL
1)	Ар	plication N	lumber: APP0090440	2)	Gazette Number: LGKZNG19-2017-AUG
3)	ю			4)	Applicant Address: P.O. BOX 125 HLUHLUWE KWAZULU-NATAL
					3960
5)			nce Holder: NOT APPLICABLE APPLICABLE	6)	Existing Licence Holder Address: NOT APPLICABLE
7)	Ту	pe of appli	cation: ADD AUTHORISATIONS/ROUTES	8)	Operating Licence Number: LGKZN0603000120
9)	Ve	hicle Type	: MINIBUS	10)	1 X 15 (SEATED) + 0 (STANDING)
11)	Re	gion: UMK	HANYAKUDE		
12.1		HLUHLUW	/E TAXI RANK TO NONGOMA TAXI RANK.		
		LODGE TU MTHWADI ROAD PAS	JRN RIGHT ONTO P475 ROAD PASS ZIFUN LANA STORE, EVUKANE AREA CROSS IWE	IDENI ELA RI	ONGE FARM AND CROSS N2 ROAD PASS TREE NGODINI AREA ZIBAYENI TRIBAL, IVER AND PROCEED TURN RIGHT ONTO R618 RIVER TO NONGOMA TAXI RANK AND RETURN
12.2		NHLWATH	II TO HLUHLUWE TAXI RANK.		
		P475 PAS NGANWIN	S ZIBAYENI TRIBAL, NGODINI AREA AND P	PASS Z	SHAMHLOPHE, KWESA MATHONGA TURN ONTO ZIFUNDENI MACABUZELA AND TURN LEFT AT ODGE UMZINENE RIVER AND CROSS N2 ROAD XI RANK AND RETURN.
12.3		HLUHLUW	/E TAXI RANK TO HLABISA.		
		CROSS N ZIEUNDEN TURN LEF WELA RIV	2 ROAD PASS TREE LODGE KWASIMOLO A NI SCHOOL NGOODINI AREA, EZIBAYENI T T ONTO P475 PASS NHLWATHI CLINIC, PR	AND T RIBAL ROCEE	D TO R22 ROAD PASS MKONGE FARM AND FURN RIGHT ONTO P475 ROAD PASS _, PASS KWESAMATHONGA, KWATEBA AND ED AND PASS SOKESIMBONE STORE CROSS _ABISA HOSPITAL TO HLABISA TAXI RANK AND
12.4		FROM HL	ONTO R22 ROAD. PASS FALSE BAY, KW	AKAAS	AD PASS HLUHLUWE RAILWAY TURN RIGHT & S, MDUKU, AND MNQOBOKAZI PASS LOWER NE TAXI RANK AND RETURN TO THE SAME

*			transport			GAZETTE
2			Transport			LGKZNG19-2017- AUG
	ALGSUSUS	E SUR	Province of KwaZulu-Natal			REGION: ALL
1)	Ар	plication N	Number: APP0090444	2)	Gazette Number: LG	KZNG19-2017-AUG
3)	ID	NO. 63120 sociation:	P MKHIZE 55362084 HLUHLUWE L.AND L.DIST. TAXI OWNERS	4)	Applicant Address: P.O. BOX 125 HLUHLUWE KWAZULU-NATAL	
					3960	
5)			nce Holder: NOT APPLICABLE APPLICABLE	6)	Existing Licence Hol NOT APPLICABLE	der Address:
7)	Ту	pe of appli	cation: ADD AUTHORISATIONS/ROUTES	8)	Operating Licence N LGKZN0603000218	umber:
9)	Ve	hicle Type	: MINIBUS	10)	1 X 13 (SEATED) + 0	(STANDING)
,		gion: UMK	HANYAKUDE			
12.1		HLUHLUV	VE TAXI RANK TO NONGOMA TAXI RANK.			
		LODGE TI MTHWAD ROAD PA	UHLUWE TURN RIGHT TO R22 ROAD PASS JRN RIGHT ONTO P475 ROAD PASS ZIFUN LANA STORE, EVUKANE AREA CROSS IWE SS MVULAZI AREA, BHEKUMTHETHWA, IM AME ROUTE.	IDENI ELA RI	NGODINI AREA ZIBAY VER AND PROCEED T	ÉNI TRIBAL, URN RIGHT ONTO R618
12.2		NHLWATH	H TO HLUHLUWE TAXI RANK.			
		P475 PAS NGANWIN	LWATHI CLINIC P451 ROAD PASS TEBHA, S ZIBAYENI TRIBAL, NGODINI AREA AND F II ONTO R22 ROAD PASS SIMOLO AREA TF) AND PASS MKONGE FARM TO HLUHLUV	PASS Z	ZIFUNDENI MÁCABUZI ODGE UMZINENE RIVI	ELA AND TURN LEFT AT ER AND CROSS N2 ROAD
12.3		HLUHLUV	VE TAXI RANK TO HLABISA.			
		CROSS N ZIEUNDEI TURN LEF WELA RIV	UHLUWE TAXI RANK TURN RIGHT TO PRO 2 ROAD PASS TREE LODGE KWASIMOLO / NI SCHOOL NGOODINI AREA, EZIBAYENI T FT ONTO P475 PASS NHLWATHI CLINIC, PF /ER AND INZIMANENI RIVER PROCEED PAS THE SAME ROUTE.	AND T RIBAL ROCEE	URN RIGHT ONTO P4 , PASS KWESAMATHO ED AND PASS SOKESI	75 ROAD PASS DNGA, KWATEBA AND MBONE STORE CROSS
12.4		HLUHLUV	VE TO MBAZWANE TAXI RANK.			
		PROCEED	UHLUWE TAXI RANK TURN LEFT ONTO R2 O ONTO R22 ROAD. PASS FALSE BAY, KW IVER PROCEED ONTO R22 ROAD TO MBA	AKAAS	s, Mduku, and Mnqq	DBOKAZI PASS LOWER

2			transport Department: Transport Province of KwaZulu-Natal			ETTE 19-2017- : ALL
1)	Ар	plication N	Number: APP0090884	2)	Gazette Number: LGKZNG19-2	2017-AUG
3)	ID As	NO. 46052	EDENDALE ESIGODINI TAXI	4)	Applicant Address: PO BOX865 EDENDALE 3217	
5)		isting Lice NO. 56091	nce Holder: TL MWELI 95438083	6)	Existing Licence Holder Addr P.O BOX 865 EDENDALE KWAZULU NATAL	ess:
					3217	
7)	Ту	pe of appli	cation: NORMAL TRANSFER	8)	Operating Licence Number: LGKZN0403000207	
9)	Ve	hicle Type	: MINIBUS	10)	1 X 15 (SEATED) + 0 (STANDIN	NG)
11)	Re	gion: UMC	GUNGUNDLOVU			
12.1		EDENDAL RETEIF S FROM DE STREET L	IGODINI TERMINUS THROUGH GEOR E ROAD RIGHT INTO LONGMARKET S TREET TERMINAL. STINATION ALONG PIETERMARITZ S ⁻ .EFT INTO EDENDALE ROAD TO MUN NI TERMINUS.	STREET LEF	T INTO RETIEF STREET TO DI	ESTINATION AT
12.2					RETIEF STREET ETERMARITZ T. RIGHT INTO	
12.3	3 FROM TERMINUS AT ENHLAZATSHE THROUGH GEORGETOWN ROAD 5 TO MUNICIPAL ROAD 7 LEFT INTO EDENDALE ROAD RIGHT AT LONGMARKET STREET LEFT AT RETIEF STREET LEFT AT PIETERMARITZ STREET TO DESTINATION POINT AT ASMALLS CAR PARK OFF PIETERMARITZ STREE FROM DESTINATION ALONG PIETERMARITZ STREET LEFT INTO WEST STREET RIGHT AT LOOP STREET LEFT AT EDENDALE ROAD TO MUNICIPAL ROAD 7 THROUGH GEORGETOWN ROAD 5 TO ENHLAZATSHE TERMINUS.				F AT ARITZ STREET. AT LOOP	
12.4	ļ	1. SMERC	TO PIETERMARITZBURG.			
	FROM SMERO TERMINUS AT WATERWORKS THROUGH GEORGETOWN ROADS, 9, 8, 6 TURN RIGHT TO MUNICIPAL ROAD 7 TO EDENDALE ROAD RIGHT AT LONGMARKET STREET LEFT AT RETIEF STREET LEFT AT PIETERMARITZ STREET TO DESTINATION AT ASMAL'S CAR PARK OFF PIETERMARITZ STREET FROM DESTINATION ALONG PIETERMARITZ STREET LEFT INTO WEST STREET RIGHT AT LOOP STREET LEFT INTO EDENDALE ROAD TO MUNICIPAL ROAD 7 GEORGETOWN ROADS 6, 8, & 9 TO SMERO TERMINUS AT WATERWORKS.					

			transport Department: Transport Province of KwaZulu-Natal			GAZETTE LGKZNG19-2017- AUG REGION: ALL
1)	Ар	plication N	lumber: APP0091266	2)	Gazette Number: LG	KZNG19-2017-AUG
3)	ID	NO. 62102	I MDAKANE 05716086 ESTCOURT DISTRICT TAXI ASSOCIATION	4)	Applicant Address: P O BOX 1466 ESTCOURT KWAZULU- NATAL	
					3310	
5)			nce Holder: NOT APPLICABLE APPLICABLE	6)	Existing Licence Hol NOT APPLICABLE	der Address:
7)	Ту	pe of appli	cation: NEW OPERATING LICENCE	8)	Operating Licence N	umber: LKNKZN0113829
9)	Ve	hicle Type	: MINIBUS	10)	1 X 16 (SEATED) + 0	(STANDING)
11)	Re	gion: UTH	UKELA			
12.1		ALTERNA From appr Street, into reverse (su ALTERNA From appr Street into SETTING 1.Bacon Fa Street into 2.Narrowte 3.Masonite 4.Masonite	LDS TO ESCOURT TIVE ROUTE oved Taxi Rank in Cornfields along D489 left o Alexandra Street to approved Taxi Rank in A ubject to restriction number 5, picking up and TIVE ROUTE oved Taxi Rank in Frere, turn right into R103, approved Taxi Rank in Alexandra Street and DOWN AND PICKING UP PASSENGERS: actory Road R103 into Connor Street into Ale o Taxi Rank. ex into Loskop Road; a into Broomcliffe Road; into Bank Road; and nto Bank Road	Alexanc setting into Lo return	Ira Street and return ald down enroute). orne Street, into Harding along forward route in r	ng the forward route in Street, turn into Alexandra

		transport Department: Transport Province of KwaZulu-Natal	GAZETTE LGKZNG19-2017- AUG REGION: ALL
12.2	CONDITIO	ONS -	
	CONDITIO	ONS/RESTRICTIONS	
		ngers may be picked up and / or set down only designated inks or Taxi Stops, which shall exclude Bus Stops.	
	Vereeni Johanne leaving	inbound trip to Durban, Pietermaritzburg, Empangeni, iging, Vryheid, Ladysmith, Qwaqwa, Newcastle, and esburg no passengers may be picked up enroute from the magisterial of Escourt until reaching the tion rank.	
		return trip to Dundee, no passengers may be set down aching the Magisterial District of Escourt.	
	the writt	r ranking on private property is not permitted without ten permission of the landlord, a copy of which must blied to the Board before uplifting the operating	
		t having entered into an agreement with the other rs on a common route, as contemplated by Section 88	
	passeng	of Act 22 of 2000, picking up or setting down of gers on such route is not permitted. A copy of such ent must be supplied to the Board.	
	that can	s, whether on-street or off-street, only the taxis be accommodated in the demarcated area may occupy c, excess vehicles must hold elsewhere at designated arrears.	
	uplifting particula	ermits or letters of authority must be produced when i, in respect of all ranks in Municipal arrears, in ar major towns and cities and in particular in of inter-provincial destinations.	
		hicle must be covered by motor vehicle insurance as personal liability insurance.	
	to the co faith and the route to it hav informat error. In	ocation of any route or portion of he route is subject ondition that has been approved and allocated in good d such route will be invalid should it transpire that e or portion thereof will, or has caused conflict due ving been approved based on incorrect or false tion supplied to the Board, or as a result of an a such instance the operating licence must bereturned coard for correction.	

		transport Department: Transport Province of KwaZulu-Natal			GAZETTE LGKZNG19-2017- AUG REGION: ALL
1)	Application I	Number: APP0091288	2)	Gazette Number: LG	KZNG19-2017-AUG
3)	Applicant: D ID NO. 70022 Association:		4)	Applicant Address: PO BOX 2122 RICHMOND KWAZULU-NATAL	
5)	Existing Lice ID NO. NOT A	ence Holder: NOT APPLICABLE APPLICABLE	6)	3780 Existing Licence Hol NOT APPLICABLE	der Address:
7)	Type of appl	ication: NEW OPERATING LICENCE	8)	Operating Licence N	umber: LKNKZN0129461
9)	Vehicle Type	: MINIBUS TAXI	10)	1 X 9-16 (SEATED) +	0 (STANDING)
11)	Region: UMC	GUNGUNDLOVU			
12.1	MAQELEN	NI			
	ROUTE 1 INBOUND (FORWARD) FROM (Origin): Imbali Unit J Terminus- Maqeleni J1 (KPE0033) Via: J1, J2, Route 13 (KwaPata), MR7, Edendale, Longmarket, Retief, Pietermaritz, Slatter TO (Destination): Slatter Street Taxi Terminal (KPC0023) OUTBOUND (RETURN) FROM (Origin): Slatter Street Taxi Terminal (KPC0023) Via: Pietermaritz, West Street Bus/Taxi Station, West, Loop, Edendale, MR7, Route 13 (KwaPata), J2, J1 TO (Destination): Imbali Unit J Terminus- Maqeleni J1 (KPE0033)				
12.2	ROUTE 2 INBOUND FROM (OI Via: (f Via: TO(Destin OUTBOUI FROM(OF (f VIa: T	MBALI CC (FORWARD) RIGIN): Imbali Unit CC -Thwala /icinity,Imbalenhle Clinic KPE0190) Thwala, Route 13 Kwapata),MR7,Edendale, ietermaritzburg,Retief,Pietermaritzburg Slatter ation): Slatter Street Taxi Terminal (KPC0023) ND (RETURN) RIGIN): Slatter Street Taxi Terminal (KPC0023) Pietermaritz,West Street Bus/bus axi station, West, Loop, Edendale, IR7,Route 13 (KwaPata) Thwala hation):Imbali Unit CC-Thwala Vinicity - Imbalenhle Clinic (KPE0190)			

		transport Department: Transport Province of KwaZulu-Natal		GAZETTE LGKZNG19-2017- AUG REGION: ALL	
1)	Application I	Number: APP0091293	2)	Gazette Number: LGKZNG19-2017-AUG	
3)	Applicant: T. ID NO. 67110 Association:		4)	Applicant Address: P.O BOX 957 EMPANGENI	
				3880	
5)	Existing Lice	ence Holder: NOT APPLICABLE APPLICABLE	6)	Existing Licence Holder Address: NOT APPLICABLE	
7)	Type of appl	ication: NEW OPERATING LICENCE	8)	Operating Licence Number: LKNKZN0128207	
9)	Vehicle Type	: MINIBUS	10)	1 X 15 (SEATED) + 0 (STANDING)	
11)	Region: UTH	UNGULU			
12.1	Start at Mancence P235 turn left at Esihlahleni the follow the circle which takes you back to P253, then you turn right at Luwanda and take a u- turn right at Kheyizana stop and go back to P253 ten turn left to D312 which is also a circle and come back to P253. From P253 then turn left to join up R34 where they only drop off. There is no loading drop Qalakabusha, then straight along R34 road, turn left into Biyela, off load and turn right to Burne Street right down to Maxwell, then turn left to R34 right down to Old Main Road, to Inyanga Motors turn right and proceed to Tanner Road, then Gans Motors Spares, turn left to Zulment Centre they drop-off, not loading and turn back to Empangeni A - Rank offload and back same route. In terms of O235 the road, its where they pick and drop at all stops as well Luwamba, Esihlahleni, Emondini, Kwamajomela etc, and at D312 of which all of this is a gravel road.				

		transport			GAZETTE
2		Department: Transport			LGKZNG19-2017- AUG
	ALL SALE	Province of KwaZulu-Natal			REGION: ALL
1)	Application I	Number: APP0091298	2)	Gazette Number: LG	KZNG19-2017-AUG
3)	Applicant: M ID NO. 54100 Association: ASSOCIATIO	25748084 UMLAZI A B C AND W TAXI OWNERS	4)	Applicant Address: B 1028 ROAD 227 UMLAZI T/SHIP DURBAN KWA-ZULU NATAL 4066	
5)	Existing Licence Holder: BM KHANYILE ID NO. 5806100801088			Existing Licence Hol B 280 UMLAZI TOWN P.O. UMLAZI DURBAN KWA-ZULU NATAL 4031	SHIP
7)	Type of appl	ication: NORMAL TRANSFER	8)	Operating Licence N LGKZN1203000826	umber:
9)	Vehicle Type		10)	1 X 13 (SEATED) + 0	(STANDING)
	Region: NING				
	2.1 FROM EMAWELENI TAXI RANK ALONG ANY OF THE ROUTES TO MANGOSUTHU HIGHWAY, ALONG MANGOSUTHU HIGHAY, INTO R102, LEFT INTO HIMALAYAS ROAD OFF RAMP, RIGHT INTO HIMALAYAS ROAD, LEFT INTO CHIEF ALBERT LUTHULI FREEWAY (M4), RIGHT INTO WEST STREET, RIGHT INTO POINT ROAD, RIGHT INTO BAY TERRACE, RIGHT INTO SHEPSTONE ROAD, LEFT INTO PINE STREET, INTO RUSSELL STREET, AND PROCEED TO THE RANK IN RUSSELL STREET FROM EMAWELWENI TAXI RANK ALONG ANY OF THE ROUTES INTO AND ALONG MANGOSUTHU HIGHWAY, LEFT INTO PRINCE MSHIYENI HOSPITAL AND RETURN, TURNING RIGHT INTO MANGOSUTH HIGHWAY, LEFT INTO SIBUSISO MDAKANE ROAD, INTO PRINCE MCWAYIZENI ROAD, PROCEED TO EZIMBUZINI TAXI RANK AND RETURN TO EMAWELWENI TAXI RANK ALONG THE SAME ROUTE IN REVERSE."4. RETURN JOURNEY: DURBAN TO UMLAZI (A,B,C & W) "FROM THE TAXI RANK ON RUSSELL STREET, ALONG RUSSELL STREET, LEFT INTO LEOPOLD STREET, INTO MARKET ROAD, INTO CHIEF ALBERT LUTHULI FREEWAY (M4), INTO MANGOSUTHU HIGHWAY (M30) OFF RAMP, INTO MANGOSUTHU HIGHWAY, RIGHT INTO SOLOMON MAHLANGU ROAD, AND PROCEED ALONG ANY OF ROUTES IN REVERSE TO THE STARTING POINT. FROM EZIMBUZINI TAXI RANK, RIGHT INTO PRINCE MCWAYIZENI ROAD, INTO SIBUSISO MADAKANE ROAD, LEFT INTO MANGOSUTHU HIGHWAY, RIGHT INTO SOLOMON MAHLANGU ROAD, AND PROCEED ALONG ANY OF ROUTES IN REVERSE TO THE STARTING POINT.				
12.2	ROAD, RI	MAWELENI TAXI RANK (ON ROAD 2003), AL GHT INTO ROAD 336, RIGHT INTO ROAD N N MAHLANGU, LEFT INTO MANGOSUTHU H	O.304	, RIGHT INTO VENIYE	
12.3		1AWELWENI TAXI RANK (ON ROAD 2003) A TO ROAD NO.403 AND RETURN, RIGHT INT /.			
12.4	FROM TH INTO MAF (M30) OFF PROCEEL EZINMBU FROM EZ ROAD, LE	TO UMLAZI (A,B,C & W) IE TAXI RANK ON RUSSELL STREET, ALON RKET ROAD, INTO CHIEF ALBERT LUTHULI F RAMP, INTO MANGOSUTHU HIGHWAY, R D ALONG ANY OF ROUTES (1) OR (2) IN RE ZINI TO UMLAZI (A, B, C & W) IMBUZINI TAXI RANK, RIGHT INTO PRINCE IFT INTO MANGOSUTHU HIGHWAY, RIGHT I ROAD AND PROCEED ALONG ROUTES (1	FREE IGHT VERS MCW INTO	WAY (M4), INTÓ MANG INTO SOLOMON MAHL E TO THE STARTING F AYIZENI ROAD, INTO S SOLOMON MAHLANG	GOSUTHU HIGHWAY ANGU ROAD, AND POINT. SIBUSISO MADAKANE U ROAD, LEFT INTO

		transport Department: Transport Province of KwaZulu-Natal		GAZETTE LGKZNG19-2017- AUG REGION: ALL		
1)	Application	Number: APP0091299	2)	Gazette Number: LGKZNG19-2017-AUG		
3)	ID NO. 730	SW NGUBANE 5285496085 n: HIGHFLATS TAXI ASSOCIATION	4)	Applicant Address: P O BOX 282 HIGHFLATS KWA-ZULU NATAL 3306		
5)	5) Existing Licence Holder: B NGUBANE ID NO. 4006240151087			Existing Licence Holder Address: MAZABEKWENI LOCATION HIGHFLATS KWAZULU NATAL KWA-ZULU NATAL 3306		
7)	Type of ap	plication: DECEASED TRANSFER	8)	Operating Licence Number: LKNKZN0155654		
9)	Vehicle Ty	pe: NOT AVAILABLE	10)	1 X 14 (SEATED) + 0 (STANDING)		
11)	Region: SI	SONKE				
	 ROUTE 1 : HIGHFLATS TO DURBAN From Highflats Taxi Rank, turn left into R612 and proceed to Park Rynie, left into N2 and proceed to Durban, entering Durban along the (M4) Southern Freeway, turn left into Moore Road and proceed to rank 100A in Sydr Road and return to Highflats taxi rank as follows: RETURN ROUTE: 1.1 From Sydney Road Taxi Rank, right into Canberra Road or Mc Donald Road, right into Gale Street and proceed as per route 1 in the opposite direction to Highflats Taxi Rank. INBOUND ROUTE 2 Same as route 1 up to M4 then: left into Smith Street or left into Moore Road, right into Warwick Avenue, left into Etna Road Taxi Rank, and return substantially along the same routes to Highflats. 					
12.2	From Hi Rank in Road,Al return a return to	ROUTE 2: HIGHFLATS TO PIETERMARITZBURG From Highflats Taxi Rank, right into and along R612, turn right into R56 and proceed to Port Shepstone Road Taxi Rank in Richmond and return to R56 and proceed to Pietermaritzburg, entering Pietermaritzburg along Richmond Road,Alexandra Road, left into Commercial Road, right into Longmarket Street, left into Old Market Taxi Rank and return along Longmarket Street, right into Boschoff Street, right into Loop Street, left into Commercial Road and return to Highflats along the same route in the opposite direction.				
12.3	ROUTE 3 : HIGHFLATS TO IXOPO From Highflats Taxi Rank into along R612 to Ixopo, left into main street to the Ixopo Taxi Rank in main street and return to Highflats Taxi Rank along the same route in the opposite direction.					

		transport Department: Transport Province of KwaZulu-Natal		GAZETTE LGKZNG19-2017- AUG REGION: ALL
1)	Application N	lumber: APP0091303	2)	Gazette Number: LGKZNG19-2017-AUG
3)	Applicant: S ID NO. 73052 Association:		4)	Applicant Address: P O BOX 282 HIGHFLATS KWA-ZULU NATAL 3306
5)) Existing Licence Holder: B NGUBANE ID NO. 4006240151087		6)	Existing Licence Holder Address: P O BOX 471 HIGHFLATS KWAZULU NATAL
				3306
7)	Type of appli	cation: DECEASED TRANSFER	8)	Operating Licence Number: LGKZN0503000227
9)	Vehicle Type	: MINIBUS	10)	1 X 15 (SEATED) + 0 (STANDING)
11)	Region: SISC	DNKE		
12.1	AND PRO INTO MOO RANK AS FROM SY	CEED TO DURBAN, ENTERING DURBAN DRE ROAD AND PROCEED TO RANK 100 FOLLOWS: DNEY ROAD TAXI RANK, RIGHT INTO CA	ALONG A IN SYI	D PROCEED TO PARK RYNIE, LEFT INTO N2 THE (M4) SOUTHERN FREEWAY, TURN LEFT DNEY ROAD AND RETURN TO HIGHFLATS TAXI A ROAD OR MC DONALD ROAD, RIGHT INTO PPOSITE DIRECTION TO HIGHFLATS TAXI
	INBOUND SAME AS INTO WAR	ROUTE 1 UP TO M4 THEN: LEFT INTO SI	AND PR	REET OR LEFT INTO MOORE ROAD, RIGHT OCEED TO ETNA ROAD TAXI RANK, AND HIGHFLATS.
12.2		GHFLATS TAXI RANK INTO ALONG R612 K IN MAIN STREET AND RETURN TO HIG		PO, LEFT INTO MAIN STREET TO THE IXOPO S TAXI RANK ALONG THE SAME ROUTE.

		Department:		GAZETTE LGKZNG19-2017-		
4	AUSSIALUE SAUK	Transport Province of KwaZulu-Natal		AUG REGION: ALL		
1)	Application	Number: APP0091309	2)	Gazette Number: LGKZNG19-2017-AUG		
3)	Applicant: ID NO. 570	MN MBATHA 4255239081 n: A RANK TAXI ASSOCIATION	4)	Applicant Address: PO BOX 8362 EMPANGENI RAIL		
	Existing Licence Holder: NOT APPLICABLE ID NO. NOT APPLICABLE			3910 Existing Licence Holder Address: NOT APPLICABLE		
7)	Type of ap	plication: NEW OPERATING LICENCE	8)	Operating Licence Number: LKNKZN0115049		
1		pe: MINIBUS	10)	1 X 15 (SEATED) + 0 (STANDING)		
<u> </u>		HUNGULU				
12.1	ROUTE From Ap passeng	proved A-Rank into R34, into John Ross Hig	hway to R	tichardsbay C.B.D. approved Taxi Rank, return with		
12.2	ROUTE From ap passeng	proved A-Rank into R34, into R66 into Osbo	orn Road	to Eshowe rank pick and drop and return with		
12.3		-	Rekenhol	dm into Victoria Street to Melmoth Rank pick and		
12.4	ROUTE From ap passeng	proved A-Rank R34 into East Street into Chu	Irch Stree	t into Vryheid Plaza pick and drop and return with		
12.5			nto Voortre	ekker & proceed to Newcastle Taxi Rank and return		
12.6			anderers/	Street, Park City Taxi Rank No.2, Johannesburg		
12.7	ROUTE From ap passeng	proved A-Rank R34, N2, M27, M4, R102, M1	17 to Durb	an Station and pass Berea and return with		
12.8	ROUTE From ap		angu into	Nquthu Taxi Rank to Empangeni with Passengers.		
12.9		proved A-Rank R34, Piet Retief, R226, P503	, to Nkano	dla and return with passengers.		
12.10	From Ap	ROUTE 10 From Approved A-Rank R34, Bryn Street into OK Bazaar Handson Road, Tanner Road, N2 pass Gingindlovu and proceed to Mandeni Taxi Rank and return with passengers.				
12.11	From ap Gingind	ROUTE 11 From approved A-Rank R34, Biyela Street, Bryn Street, OK Bazaar, Handson Road, Tanner Road, N2, pass Gingindlovu pass Mandeni pass Tugela, Maphumulo pass Greytown along R74 pass Mooi-River along R622, R103, Diamond Road, Harding Street, Alexander Street to Estcourt and return with passengers.				



transport Department: Transport

Province of KwaZulu-Natal

GAZETTE LGKZNG19-2017-AUG

REGION: ALL

12.12 ROUTE 12

From approve A-Rank R34 Biyela Street, Bryn Street, OK Bazaar, Union Street, Z.S. M Road N2 pass Nseleni into R102 pass Mtubatuba along P237 pass Hluhluwe and proceed to Mkuze and return with passengers

	transport Department: Transport Province of KwaZulu-Natal		GAZETTE LGKZNG19-2017- AUG REGION: ALL
1)	Application Number: APP0091311	2)	Gazette Number: LGKZNG19-2017-AUG
3)	Applicant: CSS MAZEKA ID NO. 5808215478083 Association: IMBALI UNIT 1&2 TAXI ASSOCIATION	4)	Applicant Address: 7 KAREL LANDMAN ROAD GRANGE PIETERMARITZBURG KWA-ZULU NATAL 3200
5)	Existing Licence Holder: NOT APPLICABLE ID NO. NOT APPLICABLE	6)	Existing Licence Holder Address: NOT APPLICABLE
7)	Type of application: NEW OPERATING LICENCE	8)	Operating Licence Number: LKNKZN0122548
9)	Vehicle Type: MINIBUS TAXI	10)	1 X 9-16 (SEATED) + 0 (STANDING)
11)	Region: UMGUNGUNDLOVU		

	transport Department: Transport Province of KwaZulu-Natal	GAZETTE LGKZNG19-2017- AUG REGION: ALL
12.1	ROUTE 1	
	IMBALI 1&2 (VIA FJSITHOLE OR MTHOMBOTHI)	
	FROM (ORIGIN) : Mathunga Road Terminus (KPE0002) TO(DESTINATION): Slatter Street Taxi Terminal(KPC0023)	
	ROUTE : Mathunga, Sinkwazi,F.J.Sithole, Sutherland, Moses Mabhida (Edendale),Longmarket (Langalibalele),Retief,Pietermaritz,Slatter	
	OUTBOUND: FROM(ORIGIN) : Slatter Street Taxi Terminal (KPC0023) TO(DESTINATION): Mathunga Road Terminas (KPE0002)	
	ROUTE : Pietermaritz,Pine,Moses Mabhida Edendale0, Sutherlands,F.J.Sithole,Sinkwazi,Mathunga	
	ALTERNATIVE ROUTE INBOUND	
	A. Mathunga, Sinkwazi, Mbhelebhele,Sikale,Mthombothi,Sibhubhu, Surtherland,Noses Mabhuda(Edendale),Langalibalele(Longmarket), Retief,Pietermaritz	
	OUTBOUND: A.1 Pietermaritz,West Street Bus/Taxi Station,West,Loop, Edendale,Sutherland,F.J.Sithole,Sinkwazi,Mathunga	
	A.2 Pietermaritz,West Street Bus/Taxi Station,West,Burger,Edendale,Sutherland F.J.Sithole,Sinkwazi,Mathunga	
	A.3 Pietermaritz,West Street Bus/Taxi Station,West,Prince Alfred, Campdrift,Edendale,Sutherland,F.J.Sithole,Sinkwazi,Mathunga	
	B.1 Pietermaritz,West Street Bus/Taxi Station Station,West,Loop, Edendale,Sutherland,Sibhubhu,Mthombothi,Sikale,Mbhelembhele Sinkwazi,Mathunga	
	B.2 Pietermaritz,West Street Bus/TaxiStation,West,Burger,Edendale Sutherland,Sibhubhu,Mthombothi,Sikale,Mbhelembhele,Sikwazi Mathunga	
	B.3 Pietermaritz,West StreetBus/Taxi Station,West,Prince Alfred, Campdrift,Edendale,Sutherland,Sibhubhu,Mthombothi,Sikale Mbhelembhele,Snkwazi,Mathunga	

	transport Department: Transport Province of KwaZulu-Natal	GAZETTE LGKZNG19-2017- AUG REGION: ALL
12.2	ROUTE 1	
	IMBALI 1&2 (VIA MBABAZANE ROAD)	
	INBOUND	
	FROM(Origin : Mathunga Road Terminus (KPE0002) TO(Destination) : Slatter Street Taxi Terminal(KPC0023)	
	ROUTE : Mathunga,Mbabazane,Ncema,Sutherland,Moses Mabhida(Edendale),Longmarket (Langalibalele), Retief,Pietermaritz,Slatter	
	OUTBOUND: FROM (ORIGIN) : Slatter Street Taxi Terminal (KPC0023) TO (DESTINATION): Mathunga Road Terminus(KPE0002)	
	ROUTE : Pietermaritz,Pine,Moses Mabhida (Edendale) Sutherland, Ncema,Mbabazane,Mathunga	
	ALTERNATIVE ROUTES	
	INBOUND A.Mathunga,Mbabazane,Ncema,Surtherland,Edendale,Newport,Palfram, Buntine,Newport,Edendale,Langalibalele (Longmarket,Retief, Pietermaritz	
	OUTBOUND: A. Pietermaritz, West Street Bus/Taxi Station,West,Loop,Edendale,Newport,Buntine,Palframan,Edendale Sutherland, Ncema, Mbabazane,Mathunga	
12.3	CONDITIONS/RESTRICTIONS	
	1.Passengers may be picked up and/or set down only at designated Taxi Ra Bus Stops.	ank or Taxi Stop, which shall exclude
	2.Entry or ranking on private property is not permitted without permission of supplied to the Board before issue operating license.	the Landlord, a copy of which must be
	3.Without having entered into an agreement with other operators on a comr 88 (2) (B) of Act 22 of 2000, the picking up or setting down of passengers o of such agreement must be supplied to the Board.	
	4.At ranks, whether on -street or off-street, only the taxis that can be accom occupy the rank, excess vehicles must hold elsewhere at designated holdin	
	5.Rank permits or letters of authority must be produced in respect of all rank major towns and cities.	ks in municipal arrears, in particular
	6. The allocation of any route or portion of a route is subject to the condition allocated in good faith and that such route will be invalid should it transpire has caused conflict due to it having been approved based on incorrect or fa or as a result of an error. In such instance the operating license must be ret	that the route or portion thereof will, or lse information supplied to the Board
	7. The vehicle must be covered by motor vehicle insurance as well as perso	nal liability insurance.

	transport Department: Transport Province of KwaZulu-Natal	GAZETTE LGKZNG19-2017- AUG REGION: ALL
12.4	ROUTE 1- IMBALI 1&2(VIA HLOKOHLOKO ROAD)	
	INBOUND FROM : Mathunga Road Terminus (KPE0002) TO : Slatter Street Taxi Terminal(KPC0023)	
	ROUTE :Mathunga,Hlokohloko,Sigwaca,Hlakanyathi Nkwazi,Ntengu,Ntiyane,Nqimfi,Thendele, Nkombe,Nkwazi,Mpala,Sinkwazi,Mbhelembhele Nogwaja,Mpunzi,Nxala,Willofontein,F.J.Sithole Sutherland,Moses Mabhida(Edendale),Longmarket (Langalibalibalele),Retief,Pietermaritz,Slatter	
	OUTBOUND: FROM(ORIGIN): Slatter Street Taxi Terminal (KPC0023) TO(DESTINATION): Mathunga Road Terminal(KPE0020)	
	ROUTE : Pietermaritz,Pine,Moses Mabhida (Edendale)Sutherland,F.J.Sithole, Willofontein,Nxala,Mpunzi,Nogwaja Mbhelebhele,Sinkwazi,Mpala,Nkwazi Khombe,Thendele,Nqomfi,Ntiyane,Ntengu,Nkazi Hlalanyathi,Sigwaca,Hlokohloko,Mathunga	
	ALTERNATIVE ROUTE A. Mathunga,Hlokohloko,Sigwaca,Hlakanyathi Nkwazi,Ntengu,Ntiyane,Nqomfi,Thendele Khombe,Nkwazi,Mpala,Sinkwazi,Mbhelembhele,Nogwaja Mpunzi,Nxala,Nkonka,Willowfontein,F.J.Sithole, Sutherland,Moses Mabhida(Edendale),Longmarket (Langalibalele),Retief,Pietermaritz,Slatter	
	INBOUND	
	OUTBOUND: A. Pitermaritz,Pine,Moses Mabhida(Edendale) Sutherland,F.J.Sithole,Willowfontein,Nkonka,Nxala, Mpunzi,Nogwaja,Mbhelembhele,Sinkwazi,Mpala,Nkwazi,Khombe,Thendele Nqomfi,Ntiyane,Ntengu,Nkazi,Hlalanyathi,Sigwaca,Hlokohloko, Mathunga	

	transport Department: Transport Province of KwaZulu-Natal		GAZETTE LGKZNG19-2017- AUG REGION: ALL
1)	Application Number: APP0091336	2)	Gazette Number: LGKZNG19-2017-AUG
3)	Applicant: TM MATHONSI ID NO. 9212195293081 Association: ST WENDOLINS KLAARWATER TAXI OWNERS ASS.	4)	Applicant Address: 3093 CLERMONT RD CLERNAVILLE, PINETOWN KWA ZULU NATAL 3602
5)	Existing Licence Holder: PN MHLONGO ID NO. 6504165909081	6)	Existing Licence Holder Address: 04 LEYEN PLACE CAVERSHAM KWA ZULU NATAL 3613
7)	Type of application: NORMAL TRANSFER	8)	Operating Licence Number: LGKZN1503000967
9)	Vehicle Type: MINIBUS	10)	1 X 13 (SEATED) + 0 (STANDING)
11)	Region: DURBAN WEST		
12.1	FROM APPROVED TAXI RANK IN ST WENDOLINS TO INTO ABBOT FRANCIS ROAD, TURN RIGHT INTO HO TAXI RANK AND BACK INTO HOSPITAL ROAD, TURN INTO M1 (RICHMOND ROAD) TURN LEFT INTO WES TURN RIGHT INTO CLARK ROAD, TURN RIGHT INTO (RICHMOND ROAD) BECOMING OLD MAIN ROAD, T ANDERSON TAXI RANK AND BACK TO ST WENDOL FROM ST WENDOLINS TAXI RANK ALONG KLAARW INTAKE ROAD, TURN LEFT INTO M1 (RICHMOND RO RIGHT INTO HOSPITAL ROAD, LEFT INTO MARIANH ROAD, TURN LEFT INTO ABBOT FRANCIS ROAD, TU INTO WESTMEAD ROAD, TURN RIGHT INTO CIRCU RIGHT INTO ALEXANDER ROAD, TURN LEFT INTO A INTO WESTMEAD ROAD, TURN RIGHT INTO CIRCU RIGHT INTO ALEXANDER ROAD, TURN LEFT INTO N TURN RIGHT INTO ANDERSON ROAD STRAIGHT IN KLAARWATER TAXI RANK AND ST WENDOLINS TAX FROM ST WENDOLINS TAXI RANK INTO KLAARWAT TURN LEFT INTO INTAKE ROAD, TURN LEFT INTO N FRANCIS ROAD, TURN RIGHT INTO HOSPITAL ROA BACK INTO HOSPITAL ROAD, TURN LEFT INTO ABBOT FOAD) TURN LEFT INTO WESTMEAD ROAD, TURN CLARK ROAD, TURN RIGHT INTO ALEXANDER ROA	DSPITA N LEFT ITMEA D ALE> URN R INS TA VATER DAD), ⁻ IILL HC JRN LE IT ROA M1 (RIC TO AN KI RAN FER RC M1 (RIC D, LEF 30T FF RIGHT	AL ROAD, LEFT INTO MARIANHILL HOSPITAL INTO ABBOT FRANCIS ROAD, TURN LEFT D ROAD, TURN RIGHT INTO CIRCUIT ROAD, (ANDER ROAD, TURN LEFT INTO M1 RIGHT INTO ANDERSON ROAD STRAIGHT INTO INTO ANDERSON ROAD STRAIGHT INTO INTO LEFT INTO ABBOT FRANCIS ROAD, TURN OSPITAL TAXI RANK AND BACK INTO HOSPITAL EFT INTO M1 (RICHMOND ROAD) TURN LEFT AD, TURN RIGHT INTO CLARK ROAD, TURN CHMOND ROAD) BECOMING OLD MAIN ROAD, IDERSON TAXI RANK AND BACK TO K. DAD, RIGHT INTO DERMAT ROAD TO LUGANDA, CHMOND ROAD), TURN LEFT INTO ABBOT T INTO MARIANHILL HOSPITAL TAXI RANK AND RANCIS ROAD, TURN LEFT INTO M1 (RICHMOND INTO CIRCUIT ROAD, TURN RIGHT INTO
	BECOMING OLD MAIN ROAD, TURN RIGHT INTO AN RANK AND BACK INTO LUGAND TAXI RANK KLAAR FROM ST WENDOLINS TAXI RANK TO WELDEDATC THORNTREE AVENUE JOINING SAVANNA DRIVE, T INTO ABBOT FRANCIS ROAD, TURN RIGHT INTO HO TAXI RANK AND BACK INTO HOSPITAL ROAD, TURI INTO M1 (RICHMOND ROAD) TURN LEFT INTO WES TURN RIGHT INTO CLARK ROAD, TURN RIGHT INTO (RICHMOND ROAD) BECOMING OLD MAIN ROAD	IDERS WATE URN L OSPITA N LEFT	ON ROAD STRAIGHT INTO ANDERSON TAXI R TAXI RANK AND ST WENDOLINS TAXI RANK. ST INTO DERMAT ROAD TURN RIGHT TO EFT INTO M1 (RICHMOND ROAD) TURN LEFT AL ROAD, LEFT INTO MARIANHILL HOSPITAL I INTO ABBOT FRANCIS ROAD, TURN LEFT D ROAD, TURN RIGHT INTO CIRCUIT ROAD,
12.2	FROM ST WENDOLINS TAXI RANK TO WELBEDATC THORNTREE AVENUE JOINING SAVANNA DRIVE, T LEFT INTO SOUTH COAST ROAD (R102) TURN LEFT STREET, TURN LEFT INTO BALFOUR ROAD INTO J/ DURBAN, TURN LEFT INTO SMITH STREET, TURN F WARWICK AVENUE AND RETURN TO ST WENDOLI	URN R F INTO ACOBS RIGHT	IGHT INTO M1 (HIGGINSON HIGHWAY), TURN BARRIER LANE, TURN LEFT INTO QUALITY S ROAD, TURN RIGHT INTO M4 PROCEED TO INTO WARWICK AVENUE TAXI RANK NO.107
12.3	ST WENDOLINS TO ISIPINGO		
	FROM ST WENDOLINS TAXI RANK TO WELBEDACT THORNTREE AVENUE JOINING SAVANNA DRIVE, T LEFT INTO SOUTH COAST ROAD (R102) TURN LEFT MAIN ROAD (M35), RIGHT ALEXANDER AVENUE INT AND ST WENDOLINS TAXI RANK.	URN R F INTO	RIGHT INTO M1 (HIGGINSON HIGHWAY), TURN PRINCE MCWAYIZENI DRIVE, LEFT INTO OLD



transport

Transport Province of KwaZulu-Natal



LGKZNG19-2017-AUG REGION: ALL

12.4 ST WENDOLINS TO DURBAN

2.1 FROM APPROVED TAXI RANK IN ST WENDOLINS, TURN RIGHT INTO M1 (RICHMOND ROAD) TURN RIGHT INTO N3 TURN LEFT INTO OLD DUCHT ROAD, TURN RIGHT INTO MARKET ROAD, RIGHT INTO SERVICE ROAD BEHIND ENGLISH MARKET, RIGHT INTO WARWICK AVENUE RANK NO.107 AND RETURN.

2.2 FROM ST WENDOLINS TAXI RANK ALONG KLAARWATER ROAD TO KLAARWATER, TURN LEFT INTO M1 (RICHMOND ROAD) TURN RIGHT INTO N3 TURN LEFT INTO OLD DUTCH ROAD, JOINING ALICE STREET TURN RIGHT INTO SOLDIERS WAY, RIGHT INTO PINE STREET, TURN RIGHT INTO RUSSEL STREET, TURN LEFT INTO LEOPOLD STREET, LEFT MARKET ROAD, RIGHT SERVICE ROAD TO ENGLISH MARKET, RIGHT INTO WARWICK AVENUE RANK NO.107 AND BACK TO KLAARWATER AND ST WENDOLINS TAXI RANK.

2.3 FROM ST WENDOLINS TAXI RANK ALONG KLAARWATER ROAD, DERMAT ROAD TO LUGANDA, TURN LEFT INTO INTAKE ROAD, TURN LEFT M1 TURN RIGHT INTO N3, TURN LEFT INTO OLD DUTCH ROAD, RIGHT MARKET ROAD, RIGHT SERVICE ROAD BEHIND ENGLISH MARKET, TURN LEFT INTO WARWICK PLACE PROCEED TO TAXI RANK NO.107 AND BACK TO LUGANDA AND ST WENDOLINS TAXI RANK.

2.4 FROM ST WENDOLINS TAXI RANK TO WELBEDATCH WEST INTO DERMAT ROAD TO LUGANDA TURN RIGHT INTO THORNTREE AVENUE JOINING SAVANNA DRIVE, TURN RIGHT INTO M1, TURN LEFT INTO HANS DETTMAN HIGHWAY (M34) INTO LIMPUS ROAD, LEFT INTO (M5) UNDERWOOD ROAD, TURN RIGHT INTO STAPLETON ROAD, TURN RIGHT M13, TURN LEFT INTO N3, TURN LEFT INTO OLD DUTCH ROAD, RIGHT MARKET ROAD, RIGHT SERVICE ROAD BEHIND ENGLISH MARKET, RIGHT INTO WARWICK AVENUE TAXI RANK NO.107 AND BACK TO WELBEDATCH WEST AND ST WENDOLINS TAXI RANK.

		transport Department: Transport Province of KwaZulu-Natal		GAZETTE LGKZNG19-2017- AUG REGION: ALL
1)	Application	Number: APP0091339	2)	Gazette Number: LGKZNG19-2017-AUG
3)	Applicant: N ID NO. 70030 Association		4)	Applicant Address: Z 755 UMLAZI T/SHIP UMLAZI , DURBAN KWAZULU-NATAL KWA-ZULU NATAL 4031
5)		ence Holder: NOT APPLICABLE APPLICABLE	6)	Existing Licence Holder Address: NOT APPLICABLE
7)	Type of appl	ication: NEW OPERATING LICENCE	8)	Operating Licence Number: LKNKZN0146905
9)	Vehicle Type	: MINIBUS	10)	1 X 15 (SEATED) + 0 (STANDING)
11)	Region: NIN	GIZMU 2		
12.1	FROM CO PROCEE	C – SECTION TAXI RANK INTO SOUTH SPIN D TO M.R. 60 AND TURN LEFT INTO AND AL OR PROSPECTON AS PER ROUTES 6.1 OF	.ONG	DAD, LEFT INTO 2104, LEFT INTO 2103 AND UMBUMBULU ROAD (M 35) AND PROCEED TO AND RETURN ALONG THE SAME ROUTE IN
12.2	FROM AA DINGANE MPONGE	N SECTION TAXI RANK INTO DINIZULU GRO E AVENUE, RIGHT INTO NGWENYA GROOVI ILE LANE AND PROCEED TO SIMELANE DR	E, LEF IVE. E	RIGHT INTO BHUBESI LANE, RIGHT INTO ET INTO BOYI SIMELANE AVENUE, LEFT INTO ENTER SOUTH SPINAL ROAD, LEFT INTO 2104, ROAD (M 35) AND PROCEED AS PER ROUTE NO
12.3	TO PROS PROCEE AND PRO PROSPE	SPECTON D FROM M 35, LEFT INTO OLD MAIN ROAD, DCEED INTO PROSPECTON ROAD RIGHT IN	ITO A' LCOX	IT INTO JEFFELS ROAD, INTO JOINER ROAD VENUE EAST, RETURN AND TURN RIGHT INTO & ROAD, INTO JEFFELS ROAD AND PROCEED & THE FORWARD ROUTE IN REVERSE.

		transport Department: Transport Province of KwaZulu-Natal		GAZETTE LGKZNG19-2017- AUG REGION: ALL
12.4	3.3 TO DU	JRBAN		
	LEFT PF (PROSPEC MOORE R RIGHT OF	OLD MAIN ROAD ENTERED TO CTION ROAD TURN LEFT OF N ROAD TURN RIGHT OF WARWIG WEST STREET ALIGHT ONLY	M35 WITH THE FOLLOWING ROUT JEFFELS ROAD CONTINUE TO WIL CONTINUE TO M4 (INKOSI ALBER CK AVENUE GOES TO THE RANK A , TURN WITH LEFT OF FIELD STRE TREET AT THE RANK (RANK 104).	COX ROAD TURN RIGHT OF T LUTHULI), GOES LEFT OF T CITY MARKET ENTER WITH
	MARKET I OF SOUTI ABOVE R	ROAD INTO WILLIAMS/ SYDNE H COAST ROAD, LEFT OF HIM/ OUTE WHICH GOES TO UMLAZ		ROAD, EDWIN SWALES, RIGHT TO N2 CONTINUE WITH THE
	TURN RIG	GHT TO VICTORIA STRÉET, AN OR GOES TO QUEEN STREET /	RIGHT OF WEST STREET, TURN LE D TURN RIGHT WITHQUEEN STRE ^T AND TURN LEFT OF GREY STREET WITH DEVIS LANE IN THE RANK.	T AND GO TO RANK AT QUEEN
	TURN RIG	GHT OF SMITH STREET CONTINCTION OFF RAMP ENTER WITH	URN LEFT OF GREY STREET CON NUED TO M14, AND CONTINUED TO I RIGHT OF PROSPECTON ROAD, C ND ENTER TO OLD MAIN ROAD,	D N2 AND TURN LEFT TO
	TAXI RAN		OAD (M35) AND GOES TO UMLAZI. TO SAVILLE STREET TURN RIGHT (IVE.	
12.5	CONDITIC	ONS		
		NGERS MAY BE PICKED UP AN VHICH WILL EXCLUDE BUS STO	ND/OR SET DOWN ONLY AT DESIGI DPS.	NATED TAXI RANKS OR TAXI
			OPERTY IS NOT PERMITTED WITH PY OF WHICH MUST BE SUPPLIED	
	ROUTE, A DOWN OF	S CONTEMPLATED IN SECTIO	I AGREEMENT WITH OTHER OPER. N 88(2)(b) OF ACT 22 OF 2000, THE JTE IS NOT PERMITTED. A COPY O	PICKING UP AND SETTING
	IN THE DE		R OFF STREET, ONLY THE TAXIS T PY THE RANK, EXCESS VEHICLES	
	MUNICIPA		HORITY MUST BE PRODUCED IN F JOR TOWNS AND CITIES AND IN P	
	HAS BEEN SHOULD I DUE TO IT THE BOAN	N APPROVED AND ALLOCATED IT TRANSPIRE THAT THE ROU T HAVING BEEN APPROVED BA	R PORTION OF A ROUTE IS SUBJEC D IN GOOD FAITH AND THAT SUCH TE OR PORTION THEREOF WILL, C ASED ON INCORRECT OR FALSE IN RROR. IN SUCH INSTANCE THE OP ECTION.	ROUTE WILL BE INVALID OR HAS CAUSED CONFLICT NFORMATION SUPPLIED TO
		HICLE MUST BE COVERED BY INSURANCE	MOTOR VEHICLE INSURANCE AS	WELL AS PERSONAL

		transport Department: Transport Province of KwaZulu-Natal		GAZETTE LGKZNG19-2017- AUG REGION: ALL
12.6	Route 6.2	. TO PROSPECTON		
	road, right	rom M35, left into Old Main Road, right into o t into Avenue East, return and turn right into o Umlazi as per the forward route in reverse		
12.7	CONDITI	ONS - BHEKITHEMBA TAXI ASSOCIATION		
	1.Passen Bus Stops	gers may be picked up and / or set down onl s.	y at designated Taxi Ranks or T	axi Stops, which will exclude
		r Ranking on private property is not permitte st be supplied to the Board	d without the written permission	of the Landlord, a copy of
	88(2)(b) o	t having entered into an agreement with othe f Act 22 of 2000, the picking up and setting o uch an agreement must be supplied to the Bo	down down of passengers on su	
	occupy th 5. Rank p respect	s, whether on Street or Off-street, only the ta e rank, excess vehicles must hold elsewhere ermits or letters of authority must be produce of all ranks in municipality arrears, in particul wn and cities.	e at designated holding areas ed in	in the demarcated area may
	to the co good fai transpire conflict false inf error. In returned	bocation of any route or portion of a route is s condition that it has been approved and alloca ith and that such route will be invalid should that the route portion thereof will, or has ca due to it having been approved based on inco ormation supplied to the Board or as result of such instance the operating license must be to the Board for correction.	ated in it correct or of an	
		hicle must be covered by motor vehicle insur personal liability insurance.	ance as	

			transport Department: Transport Province of KwaZulu-Natal			GAZETTE LGKZNG19-2017- AUG REGION: ALL
1)	Ар	plication N	Number: APP0091340	2)	Gazette Number: LG	KZNG19-2017-AUG
3)	ID	NO. 60020	S CEBEKHULU 90408089 KING DINIZULU TAXI ASSOCIATION	4)	Applicant Address: P O BOX 4914 ESHOWE KWA-ZULU NATAL 3815	
5)	Existing Licence Holder: NOT APPLICABLE ID NO. NOT APPLICABLE		6)	Existing Licence Ho NOT APPLICABLE	lder Address:	
7)	Ту	pe of appli	ication: NEW OPERATING LICENCE	8)	Operating Licence N	lumber: LKNKZN0145814
9)	Ve	hicle Type	: MINIBUS TAXI	10)	1 X 9-16 (SEATED) +	0 (STANDING)
11)	Re	gion: UTH	UNGULU			
12.1	I	RIGHT IN KANGELA INTO OSE GARAGE-	NK A: TURN LEFT INTO NKOSI NKWANDW TO MB MTHIYANE ROAD, MAHLABEKUFEN STREET VIA ESHOWE HOSPITAL- PICK A BORN ROAD, MAJOVAS- PICK UP AND DRO PICK UP AND DROP, CHAMPS (ZULULANI AND DROP, TURN RIGHT INTO DR. TOM M RANK B.	II PICH ND DF)P, ES) TYR	(AND DROP, SIZA GA ROP, FROM ESHOWE HOWE SPAR- PICK UI E)- PICK UP AND DRC	RAGE PICK AND DROP, HOSPITAL TURN RIGHT P AND DROP, TOTAL P, ESHOWE TOWN HALL-
12.2	2	TURN LEF STREET, MAHLABE ESIKHALE NWANDW DROP, TC STREET, EJIKENI-F DROP, TC KwaMASE TO KwaM	NK B: TURN RIGHT INTO Dr. TOM MCHUGH T INTO OSBORN ROAD TO ESHOWE SPA ACROSS R66 INTO MB MTHIYANE STREET KUFENI-PICK UP AND DROP, TO KwaMON ENI-PICK UP AND DROP, VIA NKWEZELA P VE STREET, GUQABEDELE-PICK UP AND D O KwaMKHIZE-PICK UP AND DROP, TO WEI EM'GWAQENI OWEHLAYO-PICK UP AND PICK UP AND DROP, TO NAZARINE CHURC D EJIKENI LESIBILI-PICK UP AND DROP. TU EKO PPICK UP AND DROP, TO ES'BAYENI-F CHUNU PICK AND DROP, TO ENKANYEZINI P AND DROP, TO EMADANYINI-PICK UP AN A.	R-Pici , siza IDI TR ICK UI ROP, LFARE ROP, ROP, IFARE PICK I-PICK	K UP AND DROP, TUR GARAGE-PICK UP AI IBAL COURT-PICK UP P AND DROP. TURN R TO ROMAN CATHOLIG E-PICK UP AND DROP. TO ESONTWENI-PICK K AND DROP, TO EBH GHT INTO PRINCE G. ND DROP. TURN LEF UP AND DROP. TO EST	N RIGHT INTO KANGELA ND DROP, AND DROP, TO IGHT INTO NKOSI C CHURCH-PICK UP AND TURN LEFT INTONDLELA UP AND DROP, TO IANOYINI-PICK AND ZULU STREET, T INTO NDLELA STREET SITOBIHINI SEBHASI-

			transport Department: Transport Province of KwaZulu-Natal		GAZETTE LGKZNG19-2017- AUG REGION: ALL	
1) 3)	Ар	plicant: B	Number: APP0091354 G NONTANDA	2) 4)	Gazette Number: LGKZNG19-2017-AUG Applicant Address:	
	As	NO. 65010 sociation: SOCIATIO	THUTHUKANI TAXI OWNERS		PO BOX 1454 DURBAN KWA ZULU NATAL	
5)			nce Holder: NOT APPLICABLE APPLICABLE	6)	4000 Existing Licence Holder Address: NOT APPLICABLE	
7)	Ту	pe of appli	ication: NEW OPERATING LICENCE	8)	Operating Licence Number: LKNKZN0146181	
9)		•••	: MINIBUS TAXI	10)	1 X 9-16 (SEATED) + 0 (STANDING)	
11)		gion: GRE	ATER NORTH			
12.1		ROUTE				
12.2		ROUTE				
12.3		ROUTE				
12.4						
12.5		-				
	THUTHUKANI TAXI OWNERS ASSOCIATION 1. VERULAM TO NDWEDWE COURT: FROM POINT A IRELAND STREET TAXI RANK IN VERULAM TURNING RIGHT AT THE ROBOT TO TODD STREET, LOADING AND OFF-LOADING, PROCEED TO P98 LOADING AND OFF-LOADING TURN RIGHT TO P713 LOADING AND OFF-LOADING TURNING RIGHT TO D1515 LOADING AND OFF-LOADING, PROCEED TO NTAPHUKA PRIMARY SCHOOL POINT B, FROM NTAPHUKA PRIMARY, TURN RIGHT TO D1651, TURN RIGHT TO D1649 LOADING AND OFF-LOADING TO REACH NDODEMBI PRIMARY SCHOOL AND RETURN TO POINT B NTAPHUKA PRIMARY SCHOOL LOADING AND OFF-LOADING, FROM POINT B NTAPHUKA, TURN LEFT TO D1515 LOADING AND OFF-LOADING, PROCEED TO REACH P713, TURN RIGHT LOADING AND OFF-LOADING , PROCEED THROUGH P713 TO REACH P100 NAD TURN LEFT ON P100 LOADING AND OFF-LOADING, PROCEED TO REACH POINT C NDWEDWE MAGISTRATE COURT AND RETURN ON THE SAME ROUTE LOADING AND OFF-LOADING TO REACH POINT A IRELAND STREET TAXI RANK IN VERULAM.					
12.6	2. VERULAM TO BUFFELSDRAAI: FROM IRELAND STREET TAXI RANK TURN RIGHT AT THE ROBOT TO TODD STREET, LOADING AND OFF-LOADING, TURN LEFT TO OAKLANDS DRIVE LOADING, TURN RIGHT TO WESTBROOK DRIVE, LOADING AND OFF-LOADING, PROCEED TO FIREWOOD ROAD LOADING AND OFF-LOADING, TURN RIGHT TO REDCLIFFE DRIVE LOADING AND OFF-LOADING, TURN LEFT SPORTS WAY, RIGTH OAK DRIVE, RIGHT REDCLIFFE DRIVE LEFT TO P521 LOADING AND OFF-LOADING, PROCEED STRAIGHT TO REACH P93 AND RETURN ON THE SAME ROUTE LOADING AND OFF-LOADING TO REACH POINT A IRELAND STREET TAXI RANK IN VERULAM.					
12.7		FROM IRE LOADING HOSPITAI REACH P THUBALE	100 AND TURN RIGHT P100 LOADING AND	DADINO SCHOO DOFF-I HUBEL	G AN OFF-LOADING PASS OSINDISWENI DL WITH P98 TURN RIGHT D33 PROCEED TO LOADING, PROCEED WITH P100 TO REACH LETHU ON THE SAME ROUTE LOADING AND	



transport Department: Transport

Province of KwaZulu-Natal

GAZETTE

LGKZNG19-2017-AUG REGION: ALL

12.8 4. VERULAM TO HAZELMERE DAM:

FROM IRELAND STREET TAXI RANK TURN LEFT AT THE ROBOT TO MOSS STREET, LOADING AND OFF-LOADING, TURN RIGHT TO SHALMAR ROAD/P79 PROCEED TO P100 LOADING AND OFF-LOADING TURN LEFT TP P530 AND PROCEED TO P239 LOADING AND OFF-LOADING UNTIL YOU REACH THE DAM'S GATE AND RETURN BACK ON THE SAME ROUTE LOADING AND OFF-LOADING TO REACH IRELAND STREET TAXI RANK.

		transport Department: Transport Province of KwaZulu-Natal			GAZETTE LGKZNG19-2017- AUG REGION: ALL
1)	Application	Number: APP0091378	2)	Gazette Number: LG	KZNG19-2017-AUG
3)	Applicant: S ID NO. 47111 Association: ASSOCIATIC	170509085 UMLAZI NORTH TAXI OWNERS	4)	Applicant Address: C 1025 UMLAZI P O UMLAZI T/SHIP DURBAN KWA-ZULU NATAL 4066	
5)	Existing Lice ID NO. 49091	ence Holder: SM THUSI 35659082	6)	Existing Licence Hole G 737 UMLAZI T/SHIP KWAZULU NATAL KWA-ZULU NATAL 4031	der Address:
7)	Type of appl	ication: DECEASED TRANSFER	8)	Operating Licence N	umber: LKNKZN016959
9)		e: NOT AVAILABLE	10)	1 X 15 (SEATED) + 0	(STANDING)
11) 12.1	Region: NIN				
	around to PICK 'N D M4, left in right into F Street, left OR "Queen S behind the and return 1.1. From Williams F forward ro 1.2. From Inkosi Alb NB:NO PI ON THE C	roved Taxi Rank Umlazi Station North side into King Dingane, left into Sibusiso Mdakane Roa ROP left into Prince Mshiyeni Memorial Hospi to Moore Road right into Warwick Avenue, turr Point Road right into Fisher Street, right into Sh t into Queen Street Taxi Rank and proceed to the treet, right into Russell Street, left into Leopold e English Market, and proceed to the Taxi Rank as follows: Queen Street Taxi Rank, right into Russell Str Road, left into Moore Road, into Inkosi Albert Lu ute in reverse Warwick Avenue Taxi Rank, left into West Str ert Luthuli Freeway (M4), and proceed to Umla CKING UP OF PASSENGERS IN THE CBD C DUTWARD JOURNEY	ad R19 tal, bac n right i nepstor Queen Street <" eet, lef uthuli f eet, rig zi alor	02 PICK N' DROP left in ck to Mangosuthu Highw to West Street drop pass ne Street, left into Pine S Street Rank c, left into Market Road, c, left into Market Road, c, left into Leopold Street, left Freeway (M4), and proce ht into Williams Road, le ng the forward route in re	nto Mangosuthu High Way vay, left into R102, right into sengers along West Street Street, right into Field into the Service road ft into Market Road, into eed to Umlazi along the eft into Moore Road, into everse
12.2					ining South Coast Road, Road right turn Gale Street on Road, turn right into ive (M7), right into South
12.3	From App into Sibus into Isiping	roved Taxi Rank Umlazi Station North Side alc iso Mdakane Road becoming Road R1902, Pl go Old Main Road left to approved Taxi Rank a ad back to Isipingo Old Main Road and procee	CK N'E	DROP, turn left into Prine andra Road, left into Ch	ce Mcwayizeni and turn left urch Lane, turn right into
12.4	From App turn arour left into Pr R102 turn	roved Taxi Rank Umlazi Station North Side So Id back into King Dingane left into Sibusiso Md ince Mcwahyenzi and turn left into Isipingo Olo left into Prospection Industrial Area, PICK - UI same route in reverse	akane I Main	Road becoming Road Road, turn right into Ra	R1902 PICK 'N DROP, turn na Road, turn right into

		transport Department: Transport Province of KwaZulu-Natal		GAZETTE LGKZNG19-2017- AUG REGION: ALL			
12.5	5 Route 5 From Approved Taxi Rank Umlazi Station North Side Sokesimbone turn left King Dingane Borabora turn around back to King Dingane left Sibusiso Mdakane Road becoming Road R1902 PICK 'N DROP turn left Mangosuthu Highway PICK 'N DROP Prince Mshiyeni Memorial Hospital turn left to R102 Umbilo Road, Berea Road and proceed into and along the Western Freeway (N3) turn left into M13 and turn left into Richmond Road, turn right into Alexandra Road, Clark Road right into Moss Road right into Alexandra Road to Approved Taxi Stop in Swanfield Road, Westmed, and return along the same route to Umlazi North Taxi Rank in reverse						
12.6	1. ALL PA MUNICIP/ 2. NO PIC JURISDIC	ONDITIONS SSENGERS WILL BE PICKED UP AND I ALITY FOR SUCH PURPOSES K UP OF PASSENGERS WILL BE EFFE TION OF THE ASSOCIATION SAVE PAS	CTED IN AREAS WHICH DO NO	T FALL UNDER THE			
	3. ENTRY PERMISS 4. WITHO ROUTE A OF PASS	RTING POINT OR RANKING ON PRIVATE PROPERTY ION OF THE LANDLORD, A COPY OF W UT HAVING ENTERED INTO AN AGREE S CONTEMPLATED SECTION 88(2)(B) (ENGERS ON SUCH ROUTE IS NOT PER	HICH MUST BE SUPPLIED TO MENT WITH OTHER OPERATO OF ACT 22 OF 2000, THE PICKIN	THE BOARD. RS ON A COMMON IG UP OR SETTING DOWN			
	5. AT RAN ACCOMM HOLD ELS 6. NO PIC	D TO THE BOARD. NKS, WHETHER ON STREET OR OFF S IODATED IN THE DEMARCATED AREA SEWHERE. KING UP OR SETTING DOWN DOWN O N FREEWAY (N3) AND THE M13 EITHEF	MAY OCCUPY THE RANK. EXC F PASSENGERS PERMITTED O	ESS VEHICLES MUST			

		transport Department: Transport Province of KwaZulu-Natal		GAZETTE LGKZNG19-2017- AUG REGION: ALL
1)	Application	Number: APP0091385	2)	Gazette Number: LGKZNG19-2017-AUG
3)	Applicant: S ID NO. 47111 Association: ASSOCIATIC	170509085 1 UMLAZI NORTH TAXI OWNERS	4)	Applicant Address: C 1025 UMLAZI P O UMLAZI T/SHIP DURBAN KWA-ZULU NATAL 4066
5)	Existing Lice ID NO. 49091	ence Holder: SM THUSI 135659082	6)	Existing Licence Holder Address: J1407 UMLAZI T/SHIP UMLAZI, DURBAN KWAZULU NATAL 4031
7)	Type of appl	ication: DECEASED TRANSFER	8)	Operating Licence Number: LGKZN1203000384
9)	Vehicle Type	e: MINIBUS	10)	1 X 15 (SEATED) + 0 (STANDING)
11)	Region: NIN	GIZMU 2		
12.1	INTO KIN TURN LE APPROVI ROAD BA	G DINGANE LEFT INTO SIBUSISO MDAKAN FT INTO PRINCE MCWAYIZENI AND TURN I ED TAXI RANK AT ALEXANDRA ROAD, LEF	E ROA LEFT I F INTC	SIDE ALONG SOKESIMBONE ROAD, TURN LEFT AD BECOMING ROAD R1902, PICK AND 'DROP, INTO ISIPINGO OLD MAIN ROAD LEFT TO O CHURCH LANE, TURN RIGHT INTO NWABI ED TO UMLAZI TAXI RANK ALONG THE SAME
12.2	FROM UN	R SERVICE //LAZI NORTH TAXI RANK TO POINTS WITH (NB ONLY FOR INDEFINITE PERMITS / OL)		E PROVINCE OF KWAZULU NATAL AND
12.3	THE MUN AREAS W WHO ARE PROPER WHICH M OTHER C THE PICK OF SUCH OFF STR OCCUPY DOWN DO	IICIPALITY FOR SUCH PURPOSES2. NO PIC /HICH DO NOT FALL UNDER THE JURISDIC E BEING CONVEYED DIRECTLY TO THE ST TY IS NOT PERMITTED WITHOUT THE WRI UST BE SUPPLIED TO THE BOARD.4. WITH PERATORS ON A COMMON ROUTE AS CO (ING UP OR SETTING DOWN OF PASSENGI AGREEMENT MUST BE SUPPLIED TO THE EET, ONLY THE TAXIS THAT CAN BE ACCC THE RANK. EXCESS VEHICLES MUST HOL	CK UP TION ARTIN TTEN IOUT I NTEM ERS C BOAF MMOI D ELS	OF THE ASSOCIATION SAVE PASSENGERS NG POINT3. ENTRY OR RANKING ON PRIVATE PERMISSION OF THE LANDLORD, A COPY OF HAVING ENTERED INTO AN AGREEMENT WITH /PLATED SECTION 88(2)(B) OF ACT 22 OF 2000, ON SUCH ROUTE IS NOT PERMITTED. A COPY RD.5. AT RANKS, WHETHER ON STREET OR DATED IN THE DEMARCATED AREA MAY

	transport Department: Transport Province of KwaZulu-Natal	GAZETTE LGKZNG19-2017- AUG REGION: ALL
12.4	FROM APPROVED TAXI RANK UMLAZI STATION NORTH SIDE INTO SOKESIME KING DINGANE BORABORA TURN AROUND TO KING DINGANE, LEFT INTO SI R1902 PICK N' DROP LEFT INTO MANGOSUTHU HIGH WAY PICK 'N DROP LEF MEMORIAL HOSPITAL, BACK TO MANGOSUTHU HIGHWAY, LEFT INTO R102, I MOORE ROAD RIGHT INTO WARWICK AVENUE, TURN RIGHT TO WEST STRE ALONG WEST STREET RIGHT INTO POINT ROAD RIGHT INTO FISHER STREE SHEPSTONE STREET, LEFT INTO PINE STREET, RIGHT INTO FIELD STREET, TAXI RANK AND PROCEED TO QUEEN STREET RANK.	BUSISO MDAKANE ROAD T INTO PRINCE MSHIYENI RIGHT INTO M4, LEFT INTO ET DROP PASSENGERS T, RIGHT INTO
	OR	
	FROM QUEEN STREET, RIGHT INTO RUSSELL STREET, LEFT INTO LEOPOLD MARKET ROAD, INTO THE SERVICE ROAD BEHIND THE ENGLISH MARKET, A RANK.	
	RETURN	
	FROM QUEEN STREET TAXI RANK, RIGHT INTO RUSSELL STREET, LEFT INTO INTO MARKET ROAD, INTO WILLIAMS ROAD, LEFT INTO MOORE ROAD, INTO FREEWAY (M4), AND PROCEED TO UMLAZI ALONG THE FORWARD ROUTE IN	INKOSI ALBERT LUTHULI
	FROM WARWICK AVENUE TAXI RANK, LEFT INTO WEST STREET, RIGHT INTO INTO MOORE ROAD, INTO INKOSI ALBERT LUTHULI FREEWAY (M4), AND PRO THE FORWARD ROUTE IN REVERSE NB:NO PICKING UP OF PASSENGERS IN JOURNEY AND NO DROPPING OFF ON THE OUTWARD JOURNEY.	DCEED TO UMLAZI ALONG
12.5	FROM APPROVED TAXI RANK UMLAZI STATION NORTH SIDE SOKESIMBONE DINGANE, BORABORA TURN TO KING DINGANE INTO SIBUSISO MDAKANE RO R1902, PICK 'N DROP, JOINING SOUTH COAST ROAD, EDWIN SWALES VC DR SARNIA ROAD PASS ROSSBURGH, RIGHT TURN UMBILO ROAD RIGHT TURN RIGHT INTO DALTON ROAD TO APPROVED TAXI STOP IN DALTON ROAD.	OAD BECOMING ROAD
	RETURN.	
	FROM DALTON ROAD, TURN RIGHT INTO WILLIAMS ROAD, INTO SYDNEY RO ROAD, INTO EDWIN SWALES VC DRIVE (M7), RIGHT INTO SOUTH COAST ROA HIGHWAY (M30), RIGHT INTO ROAD 1902 INTO SIBUSISO MDAKANE AND PRO ROUTE IN REVERSE TO UMLAZI TAXI RANK AT UMLAZI STATION NORTH SIDE	AD, INTO MANGOSUTHU DCEED AS PER FORWARD
12.6	FROM APPROVED TAXI RANK UMLAZI STATION NORTH SIDE SOKESIMBONE DINGANE, BORABORA ROAD TURN AROUND BACK INTO KING DINGANE LEF ROAD BECOMING ROAD R1902 PICK 'N DROP, TURN LEFT INTO PRINCE MCV INTO ISIPINGO OLD MAIN ROAD, TURN RIGHT INTO RANA ROAD, TURN RIGH INTO PROSPECTION INDUSTRIAL AREA, PICK - UP AND SET DOWN AND RET TAXI RANK ALONG THE SAME ROUTE IN REVERSE.	T INTO SIBUSISO MDAKANE VAHYENZI AND TURN LEFT T INTO R102 TURN LEFT
12.7	FROM APPROVED TAXI RANK UMLAZI STATION NORTH SIDE SOKESIMBONE BORABORA TURN AROUND BACK TO KING DINGANE LEFT SIBUSISO MDAKA ROAD R1902 PICK 'N DROP TURN LEFT MANGOSUTHU HIGHWAY PICK 'N DRO MEMORIAL HOSPITAL TURN LEFT TO R102 UMBILO ROAD, BEREA ROAD AND ALONG THE WESTERN FREEWAY (N3) TURN LEFT INTO M13 AND TURN LEFT TURN RIGHT INTO ALEXANDRA ROAD, CLARK ROAD RIGHT INTO MOSS ROA ROAD TO APPROVED TAXI STOP IN SWANFIELD ROAD, WESTMED, AND RET ROUTE TO UMLAZI NORTH TAXI RANK IN REVERSE.	NE ROAD BECOMING OP PRINCE MSHIYENI O PROCEED INTO AND I INTO RICHMOND ROAD, D RIGHT INTO ALEXANDRA

			transport Department: Transport Province of KwaZulu-Natal			GAZETTE LGKZNG19-2017- AUG REGION: ALL
1)	Ар	plication N	lumber: APP0091388	2)	Gazette Number: LG	KZNG19-2017-AUG
3)	Ъ	NO . 80010	C KHANYILE 55345086 BONELLA TAXI ASSOCIATION	4)	Applicant Address: 39 BUCKINGHAM RC BONELLA MAYVILLE KWA-ZULU NATAL 4091	DAD
5)		isting Lice NO. 74031	nce Holder: V MAHARAJ 55067084	6)	Existing Licence Ho 151 WESTMEAT AVE BONNELA DURBAN 4091	Ξ
7)	Ту	pe of appli	cation: NORMAL TRANSFER	8)	Operating Licence N LGKZN1303000251	lumber:
9)	Ve	hicle Type	: MINIBUS	10)	1 X 15 (SEATED) + 0	(STANDING)
11)		<u> </u>	BAN CENTRAL			
12.1	1	BONELLA	TO RANK 46 DENNIS HURLEY STREET (Q	UEEN	STREET), DURBAN.	
		ALONG BI ROAD RIG BLINKBON ESKOTEN WESTME/ RIGHT IN CANDELL ALONG BI INTO BLIN ALONG BI (BRICKFIE FREEWAY BRIDGE), INTO CHF ROAD) PI NKOSI ST RIGHR IN DENNIS H STREET (INGCUCE PROCEEE N3 FREEV DLAMINI F GALWAY PROCEEE ROAD, RIG ROUT 1)N STOPS OI	APPROVED RANK 46 BLINKBONNIE ROAD INKBONNIE ROAD, LEFT TURN INTO BUCH GHT INTO BARNSLEY GROVE, PROCEED A INIE ROAD, RIGHT INTO BONELLA ROAD, I IE GROVE PROCEED ALONG ESKOTENE G ATH AVENUE, RIGHT INTO STANFIELD ROA TO WESTMEATH AVENUE, PROCEED ALONG A ROAD, PROCEED ALONG CANDELLA RO IGGINS ROAD, TURN LEFT INTO CARLOW IKBONNIE ROAD, PROCEED ALONG BLINK ELLAIR ROAD, RIGHT INTO JAN SMUTHS H ELD ROAD), PROCEED ALONG FELIX DLAM (, PROCEED ALONG N3 FREEWAY, EXIT AT ACROSS RIDGE ROAD INTO BEREA ROAD IS NTULI ROAD (OLD DUTCH ROAD), PROC ROCEED INTO JOHANNES NKOSI STREET REET (ALICE STREET), RIGHT INTO SOLD TO DENNIS HURLEY STREET (QUEEN STR IURLEY STREET, RIGHT INTO DA STREET (ALBERT STREET), DURBA QUEEN STREET), RIGHT INTO GARTH RO ROAD (BRICKFIELD ROAD) INTO GARTH RO NALONG JAN SMUTS WIGHWAY, RIGHT IN DA ALONG JAN SMUTS WIGHWAY, RIGHT IN ALCOMMUTERS TO BE PICKED UP AN N THE PRESCRIBED ROUTE.ALTERNATIVE QUEEN STREET), DURBAN.	KINGH ALONC PROC GROVE AD, PF NG WE DAD TU ROAD BONN IIGHW (BONN IIGHW (ALIC IERS (ALIC IERS (ALIC IERS VID W OLD S ICKFII OAD, I WAY, NTO E ALON	IAM ROAD, PROCEED BARNSLEY GROVE EED ALONG BONELL ACROSS TO CANDE ROCEED ALONG STAN ESTMEATH AVENUE A JRN LEFT INTO WIGG 0, PROCEED ALONG C IIE TURN LEFT INTO FELIX DAD (BRICKFIELD RO GE ROAD, BEREA OFF TH, PROCEED ALONG ALONG CHRIS NTUL E STREET), PROCEED ALONG CHRIS NTUL E STREET), PROCEED ALONG CHRIS NTUL E STREET), PROCEED ALONG CHRIS NTUL E STREET), PROCEED ALONG CHRIS NTUL E STREET), PROCEED ALONG CHRIS NTUL E STREET), INTO CANNO ELD ROAD) OFF RAMI JEFT INTO GALWAY F PROCEED ALONG JA BELLAIR ROAD, PROC IG BLINKBONNIE ROA ROPPED OFF ONLY A	D ALONG BUCKINGHAM AND TURN LEFT INTO A ROAD, LEFT INTO A ROAD, LEFT INTO A ROAD, LEFT INTO A ROAD, LEFT INTO AND TURN RIGHT INTO BILLA ROAD AND TURN AND TURN RIGHT INTO ALONG PROCEED DLAMINI ROAD AD) LEFT ONTO N3 F-RAMP (TOLLGATE B BEREA ROAD NORTH I ROAD (OLD DUTCH D ALONG JOHANNES DNG SOLDIERS WAY, ETURN ROUTE: RANK 46 LONG DENNIS HURLEY PROCEED ALONG OPOLD STREET), DNGATE ROAD ONTO THE P PROCEED ALONG ALONG FELIX ROAD, PROCEED ALONG IN SMUTS HIGHWAY, EED ALONG BELLAIR AD(AS PER BONNELLA T THE DESIGNATED TAXI

			transport Department: Transport Province of KwaZulu-Natal		GAZETTE LGKZNG19-2017- AUG REGION: ALL
1)	Ар	plication N	Number: APP0091392	2)	Gazette Number: LGKZNG19-2017-AUG
3)	ID I	NO . 76082	N BUTHELEZI 05701082 MGUGU TAXI OWNERS ASSOCIATION	4)	Applicant Address: 89 EMAKHEHLENI NYOSI UMLAZI 4031
5)			nce Holder: NOT APPLICABLE APPLICABLE	6)	Existing Licence Holder Address: NOT APPLICABLE
7)	Тур	pe of appli	cation: NEW OPERATING LICENCE	8)	Operating Licence Number: NOTAVAILABLE
9)	Vel	nicle Type	: MINIBUS	10)	1 X 15 (SEATED) + 0 (STANDING)
11)	Re	gion: NING	GIZMU 1		
12.1		BEFORE LOADING LEFT TO I LOADING D984 IS A HWAYI ST OFF LOA AT KWA I STOPS UI	MPULO FOLLOWING D984 AND RIGHT TO OR LOADING , D989 IS AN ALTERNATIVE N ALTERNATIVE ROUTE TO D985 STILL OF TILL OFF LOADING P1070 PROCEEDING TO DING, P1070 ALSO PROCEEDING TO NGO	TO DS ESIW TO D9 FF LO O KWA LOSHI NI , MI	283 STILL OFF LOADING OR LOADING, ODIDINI EBENI OR PROCEEDING WITH D985 STILL OFF 85 STILL OFF LOADING OR LOADING D983 AND ADING OR LOADING .ODINDINI OFF RAMP TO A- NAGALELA THEN TO ILLOVU RIVER STILL INI OFF LOADING AND LOADING, D985 ENDS PULO, HWAI, LOAD AND OFF LOADING ALL
12.2		UMBUMB PROCEEI PROCEEI HIGHWAY	DING TO FOLWENI VIA MALUKAZI NO LOAD	DING A	JPERMARKET PICK UP PASSENGERS , AND NO OFF ? LOADING, RIGHT INTO M35 AND NO OFF ? LOADING, RIGHT JOIN R603 ND OFF ? LOADING , LEFT INTO P740 RIGHT

		transport Department: Transport Province of KwaZulu-Natal		GAZETTE LGKZNG19-2017- AUG REGION: ALL
1)	Application	Number: APP0091400	2)	Gazette Number: LGKZNG19-2017-AUG
	ID NO. 43091	IZINGOLWENI TAXI OWNERS	4)	Applicant Address: P.O BOX 192 IZINGOLWENI 4260
		ence Holder: NOT APPLICABLE APPLICABLE	6)	Existing Licence Holder Address: NOT APPLICABLE
7)	Type of appl	ication: NEW OPERATING LICENCE	8)	Operating Licence Number: NOTAVAILABLE
9)	Vehicle Type	e: MINIBUS	10)	1 X 15 (SEATED) + 0 (STANDING)
11)	Region: UGl	J-OGWINI		
12.1	TAXI RAN		TO P732 RC	4. PROCEED ALONG P284 INTO APPROVED DAD TO GCILIMA TAXI RANK, OFFLOAD, LOAD E.
12.2				HT INTO P284,INTO N2,TURN LEFT INTO P58, LONG THE FORWARD ROUTE IN REVERSE.
12.3	PROCEE			T INTO N2-22, AND TURN LEFT INTO M4. (. OFFLOAD, LOAD AND RETURN ALONG THE
12.4		NGOLWENI TAXI RANK TAKE P284 TC URN ALONG THE FORWARD ROUTE I		DRE APPROVED TAXI RANK. OFFLOAD, LOAD E.
12.5	-	NGOLWENI TAXI RANK TURN LEFT TO FLOAD, LOAD AND RETURN ALONG T		OCEED ALONG N2-22 INTO HARDING TAXI ARD ROUTE IN REVERSE.
12.6		NGOLWENI TAXI RANK TAKE P284 AN IK AND RETURN ALONG THE SAME R		FT TO P732 AND STRAIGHT TO MARGATE
12.7		NGOLWENI TAXI RANK TAKE P284, TU D, LOAD AND RETURN ALONG THE FC		O P57 ROAD AND INTO BIZANA TAXI RANK. DUTE IN REVERSE.
12.8	FROM IZI	NGOLWENI TAXI RANK TURN TO N2-2	22 ORIBI FL	ATS AND RETURN ALONG THE SAME ROUTE.
12.9	IZINGOLV	VENI TO PORT SHEPSTONE TAXI RAN	IK.	
		NGOLWENI TAXI RANK TAKE P284, TH DNE TAXI RANK AND RETURN ALONG		LEFT TO N2-22 STRAIGHT THROUGH TO PORT ROUTE.
12.10	IZINGOL	WENI TO THONJENI / MAHLABATHINI.		
		NGOLWENI TAXI RANK, TURN LEFT T ATHINI AND RETURN ALONG THE SAM		JRN RIGHT TO D860 TO THONJENI /
12.1	IZINGOL	WENI TO THUNGWA TAXI RANK.		
		NGOLWENI TAXI RANK TURN LEFT TO D. LOAD AND RETURN ALONG THE FO		RN RIGHT TO D1084 TO THUNGWA TAXI RANK. DUTE IN REVERSE.

			5	transport Department: Transport Province of KwaZulu-Natal		GAZETTE LGKZNG19-2017- AUG REGION: ALL
	1)	Applicati	on l	Number: APP0091404	2)	Gazette Number: LGKZNG19-2017-AUG
	í I	I D NO . 82	2050	C MAPHUMULO)25478089 : MGUGU TAXI OWNERS ASSOCIATION	4)	Applicant Address: T77 UMLAZI T/SHIP UMLAZI 4066
				ence Holder: NOT APPLICABLE APPLICABLE	6)	Existing Licence Holder Address: NOT APPLICABLE
	7) .	Type of a	ppl	ication: NEW OPERATING LICENCE	8)	Operating Licence Number: NOTAVAILABLE
	9) '	Vehicle 1	уре	: MINIBUS	10)	1 X 15 (SEATED) + 0 (STANDING)
	11)	Region:	NIN	GIZMU 1		
ſ	12.1	MGU	GU	- ISIPINGO.		
		LOAD LEFT LOAD D984 HWAY OFF AT KV STOP	ING ING IS A 'I S ⁻ JOA VA S U	MPULO FOLLOWING D984 AND RIGHT TO OR LOADING , D989 IS AN ALTERNATIVE N ALTERNATIVE ROUTE TO D985 STILL OF TILL OFF LOADING P1070 PROCEEDING TO NDING, P1070 ALSO PROCEEDING TO NGO	TO D ESIW TO D9 FF LO O KW/ LOSHI NI , MI RIGHT	283 STILL OFF LOADING OR LOADING, ODIDINI EBENI OR PROCEEDING WITH D985 STILL OFF 85 STILL OFF LOADING OR LOADING D983 AND ADING OR LOADING .ODINDINI OFF RAMP TO A- NAGALELA THEN TO ILLOVU RIVER STILL INI OFF LOADING AND LOADING, D985 ENDS PULO, HWAI, LOAD AND OFF LOADING ALL
	12.2	UMBI PROC PROC HIGH	JME EEI EEI WAN	DING TO FOLWENI VIA MALUKAZI NO LOAI	ADING DING A	JPERMARKET PICK UP PASSENGERS , AND NO OFF ? LOADING, RIGHT INTO M35 AND NO OFF ? LOADING, RIGHT JOIN R603 ND OFF ? LOADING , LEFT INTO P740 RIGHT

			transport Department: Transport Province of KwaZulu-Natal		GAZETTE LGKZNG19-2017- AUG REGION: ALL
1)	Appli	cation N	Number: APP0091406	2)	Gazette Number: LGKZNG19-2017-AUG
3)	ID NO	. 72031	S PHAHLA 55618088 MGUGU TAXI OWNERS ASSOCIATION	4)	Applicant Address: 1570 KWAMAKHUTHA AMANZIMTOTI 4126
5)			nce Holder: NOT APPLICABLE APPLICABLE	6)	Existing Licence Holder Address: NOT APPLICABLE
7)	Туре	of appli	ication: NEW OPERATING LICENCE	8)	Operating Licence Number: NOTAVAILABLE
9)	Vehic	le Type	: MINIBUS	10)	1 X 15 (SEATED) + 0 (STANDING)
11)	Regio	n: NINC	GIZMU 1		
12.1	BI LC LE LC D9 HV OF AT ST	EFORE ADING FT TO I ADING 84 IS A VAYI ST F LOA KWA I	MPULO FOLLOWING D984 AND RIGHT TO OR LOADING , D989 IS AN ALTERNATIVE T N ALTERNATIVE ROUTE TO D985 STILL OF FILL OFF LOADING P1070 PROCEEDING TO DING, P1070 ALSO PROCEEDING TO NGOL	TO D9 ESIWI TO D99 F LO O KWA O KWA LOSHI NI , MI	983 STILL OFF LOADING OR LOADING, ODIDINI (EBENI OR PROCEEDING WITH D985 STILL OFF 085 STILL OFF LOADING OR LOADING D983 AND DADING OR LOADING .ODINDINI OFF RAMP TO A- NAGALELA THEN TO ILLOVU RIVER STILL INI OFF LOADING AND LOADING, D985 ENDS PULO, HWAI, LOAD AND OFF LOADING ALL
12.2	UI PF PF HI	MBUMB ROCEEL ROCEEL GHWAY	DING TO FOLWENI VIA MALUKAZI NO LOAD	DING DING A	UPERMARKET PICK UP PASSENGERS , 3 AND NO OFF ? LOADING, RIGHT INTO M35 AND NO OFF ? LOADING, RIGHT JOIN R603 AND OFF ? LOADING , LEFT INTO P740 RIGHT

2			transport Department: Transport Province of KwaZulu-Natal		GAZETTE LGKZNG19-2017- AUG REGION: ALL	
1)	Ар	plication N	Number: APP0091416	2)	Gazette Number: LGKZNG19-2017-AUG	
3)	ĪD	NO . 72031	S PHAHLA 55618088 MGUGU TAXI OWNERS ASSOCIATION	4)	Applicant Address: 1570 KWAMAKHUTHA AMANZINTOTI 4126	
5)			nce Holder: NOT APPLICABLE APPLICABLE	6)	Existing Licence Holder Address: NOT APPLICABLE	
7)	Ту	pe of appli	ication: NEW OPERATING LICENCE	8)	Operating Licence Number: NOTAVAILABLE	
9)	Ve	hicle Type	: MINIBUS	10)	1 X 15 (SEATED) + 0 (STANDING)	
11)	Re	gion: NINC	GIZMU 1			
12.	1	MGUGU -	- ISIPINGO.			
		LOADING LEFT TO I LOADING D984 IS A HWAYI ST OFF LOA AT KWA I STOPS UI	, AFTER NUNGWANE BRIDGE OFF RAMP MPULO FOLLOWING D984 AND RIGHT TO OR LOADING , D989 IS AN ALTERNATIVE N ALTERNATIVE ROUTE TO D985 STILL OF FILL OFF LOADING P1070 PROCEEDING TO DING, P1070 ALSO PROCEEDING TO NGO	TO D9 ESIW TO D9 F LO O KWA LOSHI NI , MI RIGHT	D985 PROCEED STILL OFF LOADING AND 983 STILL OFF LOADING OR LOADING, ODIDIN /EBENI OR PROCEEDING WITH D985 STILL OFF 985 STILL OFF LOADING OR LOADING D983 AN DADING OR LOADING. ODINDINI OFF RAMP TO 'A- NAGALELA THEN TO ILLOVU RIVER STILL INI OFF LOADING AND LOADING, D985 ENDS IPULO, HWAI, LOAD AND OFF LOADING ALL ' ALONG R603, LEFT M35, LEFT OLD MAIN	: ID
12.	2	1. ISIPING	GO TO MGUGU ROUTE.			
		PROCEED PROCEED HIGHWAY	DING TO FOLWENI VIA MALUKAZI NO LOAD	DING A	UPERMARKET PICK UP PASSENGERS , 3 AND NO OFF ? LOADING, RIGHT INTO M35 AND NO OFF ? LOADING, RIGHT JOIN R603 AND OFF ? LOADING , LEFT INTO P740 RIGHT	

		transport Department: Transport Province of KwaZulu-Natal		GAZETTE LGKZNG19-2017- AUG REGION: ALL		
1)		Number: APP0091419	2)	Gazette Number: LGKZNG19-2017-AUG		
3)	Applicant: M ID NO. 49110 Association: ASSOC.		4)	Applicant Address: H1102 UMLAZI T/SHIP UMLAZI DURBAN KWA ZULU NATAL		
				4066		
5)		ence Holder: NOT APPLICABLE APPLICABLE	6)	Existing Licence Holder Address: NOT APPLICABLE		
7)	Type of appl	ication: NEW OPERATING LICENCE	8)	Operating Licence Number: LKNKZN0123700		
9)	Vehicle Type		10)	1 X 15 (SEATED) + 0 (STANDING)		
11)						
	 11) Region: GREATER NORTH 12.1 ROUTE 1 FROM NDWENDWE AND DISTRICT TO EMTSHEBHENI (INANDA SAP) AND RETURN TO DURBAN I. ENYONI: From Enyoni D1613 to junction of P100, P100 to Mtshebheni and return 1.2 EZIMPONDWENI: Road P716 junction with P100 to Mtshebheni and return 3 GAWULA: Road D1543, Ngonweni, P100 to Mtshebheni and return 1.4 KWASEME: From Kwagoqo D869 to Ezimpondweni on Road P716 to P100, along Road P100 to Mtshebheni and return 1.5 KWASEME: From Kwagoqo D869 to Rad P100, along road P100 to Mtshebheni and return 1.6 MZINYATHI: From Kwagoqo D869 to MZINyathi and return 1.6 MZINYATHI: From Kwagoqo D1608 to Road P100, along road P100 to Mtshebheni and return 1.6 MZINYATHI: From Kwagoqo D1608 to Road P100, along road P100 to Mtshebheni and return 1.6 MXINYATHI: From Kwagoqo D1608 to Road P100, along road P100 to Mtshebheni and return 1.8 MANTOBELO: From Makhuluseni, Unnamed Road, or, D1514 to Mthuze to Road P100 to Mtshebheni and return 1.9 MEME: From Meme, Unknown Road D1600 to RoadP715 to Road P100, along P100 to Mtshebheni and return 1.9 MEME: From Meme, Unknown Road P100, along P1510 pass Tafamasi to its junction with Road P100, along P100 to Mtshebheni and return 1.10 NDWENDWE: From Ndwedwe, Road P715 to its junction with Road P100, along P100, along P100 to Mtshebheni and return 1.11 NGOZA: From Ngaco Untata on Unnamed Road, return to Road D870, P100, along to Mtshebheni and return 1.11 NGOZA: From Ngaco Mata on Unnamed Road, P102, becoming Road P100, into Road D100, becoming Road P102, becoming Road P100, into Road D100 to Mtshebheni and return 1.13 SIMAMANE: From Simamane on Road D1513 via Mangangeni on Road D1513 becoming Road P110, along Road P1100, along Road P110					

	transport Department: Transport Province of KwaZulu-Natal	GAZETTE LGKZNG19-2017- AUG REGION: ALL
12.2	ROUTE 2	
	2. FROM TRANSIT RANK (1.1 TO 14) AT MTSHEBHENI AND MANYASENI TO DURBAN (FORWARD JOURNEY)	
	From any of the above points of origin (1.1 to 1.14) to Road P100, right into M (KwaMashu Highway)-	27, left into MR93/M25, along M25
	 2.1 Into North Coast Road (R102), pass Cannaught Bridge, into Umgeni Road, right into Leopold Street, right into Warwick Avenue, left into Etna Lane and proceed to Rank No. 420 in Etna Lane. 2.2 Into North Coast Road (R102), pass Cannaught Bridge, into 	
	Umngeni Road, right into Soldiers' Way, right into Queen Street, right into Field Street and proceed to Rank No. 85 of Field Street.	
	2.3 Into North Coast (R102), pass Cannaught Bridge, into Umngeni Road, into Soldiers' Way, right into Queen Street, right into Field Street, proceed to Rank 85 on Field Street, continue along Field Street, left into Leopold Street, right into Warwick Avenue, left into Etna Lane and proceed to Rank No. 420 on Etna Lane.	

		Department: Transport Province of KwaZulu-Natal	GAZETTE LGKZNG19-2017- AUG REGION: ALL
12.3	RETURN	ROUTE: DURBAN TO MTSHEBHENI AND MANYASENI (1.1 TO 1.14)	
	into Nor MR93, 1 into Roa (1.1 to 7 4.2 From I into Car at Spag pass Er to any o CONDITIO ON RETU ALONG T PICKED L REACHIN CONDITIO 1. PASSE DESIGN STOPS. 2. ON THE UNTIL F 4. ENTRY WITHOU MUST B 5. WITHOU MUST B 6. AT RAM	RN JOURNEY NO PASSENGERS TO BE SET DOWN HE ROUTE UNTIL HHOLOHHOLO, BUT PASSENGERS CAN BE JP ALONG THE ROUTE (R102, M25, M27, P100) UNTIL G HHOLOHHOLO) DNS 2: NGERS MAY BE PICKED UP AND/OR SET DOWN ONLY AT IATED TAXI RANK OR TAXI STOP, WHICH SHALL EXCLUDE BUS	

		transport Department: Transport Province of KwaZulu-Natal		GAZETTE LGKZNG19-2017- AUG REGION: ALL		
12.4	-	D ROUTES E AND DISTRICT TAXI ASSOCIATION	I			
	ROUTE 1					
	From Ndw	edwe and District to Emtshebeni (Inand	a SAP) and return or to Durban			
	1.1. Er	iyoni: From Enyoni D1613 to junction of	P100, P100 to Emtshebheni and	return.		
	1.2. Ezimp	ondweni: Road P716 junction with P100), along P100 to Mtshebheni;and r	eturn.		
	1.3. Gawu	la: Road D1543, Ngonweni, P100 to Mtshebheni; and return.				
		oqo / Msilili: From Kwagoqo D869 to Ezi tshebheni; and return	impondweni on Road P716, Road	P716 to P100, along Road		
	1.5. Kwas	eme: From Kwaseme, Road D1608 to R	oad P100, along road P100 to Mts	shebheni; and return.		
	1.6. Mzinyathi: From Kwaseme Road D1608 to Mzinyathi and return;					
	1.7. Makhuluseni: From Makhuluseni, Unnamed Road, or, D1514 to Mkhukuze to Road P715 into Road P100 to Mtshebheni; and return.					
	1.8. Mantobelo: From Mantobelo Road 1538 into Road P715 to Road P100, along Road P100 to Mtshebheni; and return.					
		: From Meme, Unknown Road becomin), along P100 to Mtshebheni; and returr		Tafamasi to its junction with		
		dwe: From Ndwedwe, Road P715 to its of Mtshebheni; and return.	junction with Road P100, along			
	1.11. Ngoz return	a: From Ngoza to Matata on unnamed	road, return to Road D870, P100, .	Along to Mtshebheni; and		
		oyinye: From Njoboyinye on Road P102 famasi, becoming Road P100, along Ro				
		mane: From Simamane on Road D151), along Road P100 to Mtshebheni and		becoming Road P715 into		
		ane: A3827 is from D870 to Khusane a i and return.	nd then joining D1606 at Phapham	na and carries on to P100 at		

	transport Department: Transport Province of KwaZulu-Natal	GAZETTE LGKZNG19-2017- AUG REGION: ALL
12.5	ROUTE 2 2. FROM TRANSIT RANK (1.1 TO 1.14) AT MTSHEBHENI AND MANYASENI TO D JOURNEY)	OURBAN (FORWARD
	From any of the above points of origin (1.1 to 1.14), to Road P100, right into M27, lef (Kwa Mashua Highway) -	t into MR93/M25, along M25
	2.1. Into North Coast Road (R102), pass Cannaught Bridge, into Umgeni Road, right Warwick Avenue, left into Etna Lane and proceed to Rank No. 420 in Etna Lane.	into Leopold Street, right into
	2.2. Into North Coast Road (R102), pass Cannaught Bridge, into Umgeni Road, right Queen Street, right into Field Street and proceed to Rank No. 85 on Field Street.	into Soldiers' Way, right into
	2.3. Into North Coast (R102), pass Cannaught Bridge, into Umgeni Road, into Soldie Way, right into Queen Street, right in Field Street, proceed to Rank 85 on Fie Street, continue along Field Street, left into Leopold Street, right into Warwic Avenue, left into Etna Lane and proceed to Rank No. 420 on Etna Lane.	ld
12.6	ROUTE 4 4. RETURN ROUTE : DURBAN TO MTSHEBHENI AND MANYASENI (1.1 TO 1.14)	
	4.1. From Rank 85 on Field Street, into Albert Street, into Umgeni Road, into North C Highway (M25), into MR93, right into M27 pass Emtshebheni Police Station, left into any of destination points (1.1 to 1.14) above.	
	4.2. From Rank 85 on Field Street, left into Leopold Street, into Canongate Road, int right at Spaghetti Junction, into the N2, along the N2, left into Kwa Mashu Highway (M25, into the M93, right into M27, pass Emtshebheni Police Station, left into P100 ar points (1.1 to 1.14) above.	M25) off ramp, along the
	4.3. From Rank 420 on Etna Lane, left into Warwick Avenue, right into Alice Street, r into Leopold Street, into Canongate Road, into the Western Freeway (N3), right at S along the N2, Left into KwaMashu Highway (M25) Off-Ramp, along the M25, into MR Emtshebheni Police Station, left into Road P100 and proceed to any of the destination	paghetti Junction, into the N2, R93, right into M27 pass
	CONDITIONS: ON RETURN JOURNEY NO PASSENGERS TO BE SET DOWN ALONG THE ROU BUT PASSENGERS CAN BE PICKED UP ALONG THE ROUTE (R102, M25, M27, HHOLOHHOLO.	

			transport Department: Transport Province of KwaZulu-Natal			GAZETTE LGKZNG19-2017- AUG REGION: ALL
1)	Ар	plication N	Jumber: APP0091420	2)	Gazette Number: LG	KZNG19-2017-AUG
3)	Ap ID	plicant: TF NO. 47072	- VEZI	4)	Applicant Address: P.O BOX 767 ESIKHAWINI KWA-ZULU NATAL 3887	
5)			nce Holder: NOT APPLICABLE APPLICABLE	6)	Existing Licence Hol NOT APPLICABLE	der Address:
7)	Ту	pe of appli	cation: NEW OPERATING LICENCE	8)	Operating Licence N	umber: LKNKZN0119497
9)	Ve	hicle Type	: MINIBUS TAXI	10)	1 X 9-16 (SEATED) +	0 (STANDING)
11)	Re	gion: UTH	UNGULU			
12.1	 ROUTE 1. ESIKHAWINI TO RICHARDSBAY Depart Esikhawini Taxi Rank, turn left into Mthomboni Road, right into Mdlebe Mpuma (east), into Meloni (P106) carry straight down the B10 (P106), past Madlankala, turn right into R34 (John Ross Parkway), turn left West Central Arterial carry straight into Bullion Boulevard, then turn left into Taxi City Rank Richardsbay, return along the same route 				arkway), turn left West	
12.2	ROUTE 2. ESIKHAWINI TO RICHARDSBAY via Alton Depart Esikhawini Rank, left into Mthomboni Road, right into Mdlebe Mpuma (east), into Meloni (P106), carry straight down the B10 (P106), past Madlankala, turn right into R34 (John Ross Parkway), turn right into Alumina Allee, 100 metres away from the road, off loading at bus stop (Maringini), return back straight across Alumina Allee, off loading at Amalgamated, Engine Garage, Ikhwezi deport Bell, Shell Garage, ZCBF, Dollar Drive, turn right and left into Bullion Boulevard and turn left into Taxi Rank Richardsbay, and return along the same route				ay), turn right into Alumina straight across Alumina ZCBF, Dollar Drive, turn	
12.3		Depart Esi left into R3 and turn le R34, turn r Empangni	INI TO EMPANGENI RAIL khawini Rank, turn left into Mthomboni Road, o 4 (John Ross Parkway), straight into Tanner F ft into B Rank, off loading then turn into Main F ight into Maxwell Street, then left into Lot 63 T Circle, left into Tanner Road, then right into B- ell Street, left into Lot 63, taxi rank Empangeni	Road, o Road, axi Ra Rank,	off loading at Kentucky, turn left and right Grant ink, turn right into N2 (N turn right into Tanner F	Post Office, Emric Motors ham Highway, back into lgoya x Roads) straight to Road, turn left into R34, right
12.4		Depart Esi Ross Park at Central	INI TO EMPANGENI LOT 63 khawini Rank, turn left into Mthomboni Road, s way), straight into Main Road, off loading at Sp Park, Total Garage, turn right into Maxwell Stro same route	beedy,	turn left into President	Swart Avenue, off loading
12.5		Depart Esi D887 to M right into F	INI (MPEMBENI) TO RICHARDSBAY khawini Taxi Rank, turn right into Mthomboni F pembeni (Lexon tea room), turn back along D8 34 (John Ross Parkway), turn left into West C xi City Rank Richardsbay, along the same rou	387, st entral	raight down the B10 (P	106), past Madlankala, turn

CONTINUES ON PAGE 130 - PART 2

This gazette is also available free online at www.gpwonline.co.za



KwaZulu-Natal Province KwaZulu-Natal Provinsie

ISIFUNDAZWE SAKWAZULU-NATALI

Provincial Gazette • Provinsiale Koerant • Igazethi Yesifundazwe


(Registered at the post office as a newspaper) • (As 'n nuusblad by die poskantoor geregistreer) (Irejistiwee njengephephandaba eposihhovisi)

PIETERMARITZBURG

Vol. 11

14 SEPTEMBER 2017 14 SEPTEMBER 2017 14 KUMANDULO 2017 No. 1876

PART2 OF 2



	transport Department: Transport Province of KwaZulu-Natal	GAZETTE LGKZNG19-2017- AUG REGION: ALL
ESIK Depa D159 the E Kent	JTE 6. KHAWINI (PORT DUNFORD) TO EMPANGENI art Esikhawini Rank to Port Dunford, along D537 to kwaMoli tea room 97, straight to Masongo X Roads, turn left into Mdlebe Mpuma, right in 310 (P106), past Madlankal, turn left into R34 (John Ross Parkway), tu cucky, Post Office, Emric Motors, left into B-Rank, back into Main Road right into Maxwell Street, then left into Lot 63 Taxi Rank Empangni, an	nto Meloni (P106), carry straight down urn left into Tanner Road, offloading at d, left and right into Grantam Highway,
ESIk Depa Argy	JTE 7. (HAWINI TO DURBAN art Esikhawini Rank, carry straight into D1567, turn left into N2 Freewa le Road, turn left into Umgeni Road, turn right into Leopold Street, off arket Street, off loading at Berea New Market Durban, return along the	loading at Durban Station, carry straight
CON 1.PA TA: 2.EN WF SU 3.WI ON 22 SU SU SU 4.AT TH, RA HO 5.RA RE TO DE 6.TH TO GO RE MU	ITE 00 IDITIONS: ASSENGERS MAY BE PICKED UP AND/OR SET DOWN ONLY AT D XI RANK OR TAXI STOP, WHICH SHALL EXCLUDE BUS STOPS. ITRY OR RANKING ON PRIVATE PROPERTY IS NOT PERMITTED RITTEN PERMISSION OF THE LANDLORD, A COPY OF WHICH MU PPLIED TO THE BOARD. THOUT HAVING ENTERED INTO AN AGREEMENT WITH OTHER OF A COMMON ROUTE, AS CONTEMPLATED BY SECTION 88(2)(B) OF 2000, THE PICKING UP OR SETTING DOWN OF PASSENGERS CH ROUTE IS NOT PERMITTED. A COPY OF SUCH AGREEMENT PPLIED TO THE BOARD. RANKS, WHETHER ON – STREET OR OFF – STREET, ONLY THE AT CAN BE ACCOMODATED IN THE DEMARCATED AREA MAY OO NK, EXCESS VEHICLES MUST HOLD ELSEWHERE AT DESIGNAT LDING AREAS. NK PERMITS OR LETTERS OF AUTHORITY MUST BE PRODUCED SPECT OF ALL RANKS IN MUNICIPAL AREAS, IN PARTICULAR M/ WNS AND CITIES AND IN PARTICULAR INTER-PROVINCIAL STINATIONS. IE ALLOCATION OF ANY ROUTE OR PORTION OF A ROUTE IS SU THE CONDITION THAT IT HAS BEEN APPROVED AND ALLOCATE OOD FAITH AND THAT SUCH ROUTE WILL BE INVALID SHOULD IT ANSPIRE THAT THE ROUTE OR PORTION THEREOF WILL, OR H/ USED CONFLICT DUE TO IT HAVING BEEN APPROVED AND ALLOCATE OCORRECT OR FALSE INFORMATION SUPPLIED TO THE BOARD C SULT OF AN ERROR. IN SUCH INSTANCE THE OPERATING LICE! IST BE RETURNED TO THE BOARD FOR CORRECTION. IE VEHICLE MUST BE COVERED BY MOTOR VEHICLE INSURANCE	WITHOUT IST BE OPERATORS OF ACT S ON MUST BE TAXIS CCUPY THE ED D IN AJOR JBJECT ED IN - AS NN DR AS A NCE

		transport Department: Transport Province of KwaZulu-Natal		GAZETTE LGKZNG19-2017- AUG REGION: ALL	
1)	Application N	lumber: APP0091422	2)	Gazette Number: LGKZNG19-2017-AUG	
3)	Applicant: LF ID NO. 67040 Association: STREET)		4)	Applicant Address: 436 NJOMANE ROAD PINETOWN KWA-ZULU NATAL 3610	
5)	Existing Lice ID NO. NOT A	nce Holder: NOT APPLICABLE APPLICABLE	6)	Existing Licence Holder Address: NOT APPLICABLE	
7)	Type of appli	cation: NEW OPERATING LICENCE	8)	Operating Licence Number: NOTAVAILABLE	
9)	Vehicle Type	: MINIBUS	10)	1 X 15 (SEATED) + 0 (STANDING)	
11)	Region: DUR	BAN WEST			
12.1	PINETOW	N –MPUMALANGA T/SHIP.			
	ROAD – T STOP-DR TAXI STO PICKING I PASSENG WALLERS TAXI STO T/SHIP TU TAXI STO UP PASSE	URN LEFT AT THE ROBOT INTO OLD MAIN OPPING -TO GILLITS TAXI STOP DROPPIN P DROPPING AND PICKING UP PASSENG JP PASSENGERS JOIN N3-TO CLIFFDALE GERS -ON THE N3 AT THE HAMMARSDALE GARAGE TAXI STOP DROPPING AND PIC P DROPPING AND PICKING UP PASSENGE JRN LEFT TO UNIT 6(H) TAXI STOP DROPP	I RD, F IG ANI ERS – TAXI S INTEI KING KING ERS-C ING A ERS UI GA TA	ERCHANGE TURN LEFT INTO P385 PASS UP PASSENGERS-HAMMARSDALE (WEBBER) CROSS THE BRIDGE TOWARDS MPUMALANGA AND PICKING UP PASSENGERS-TO UNIT 3 (C) JNIT 4(D) TAXI STOP DROPPING AND PICKING AXI RANK DROPPING AND PICKING UP)
		TE TO BE OPERATED STRICTLY IN ACCOR OCIATION – LIMITED TO 37 VEHICLES PER		CE WITH AGREEMENT WITH MPUMALANGA	
	1.2 PINET	OWN TAXI RANK TO HAMMARSDALE INDU	JSTRI	IAL AREA.	
	TURN LEF PICKING I DROPPIN TO POLO DROPPIN INTERCH DROPPIN DROPPIN DROPPIN PICKING I	T INTO OLD MAIN RD PROCEED AND TUR JP PASSENGERS, TO MAYTIME, DROPPIN G AND PICKING UP PASSENGERS, TO EM PONY DROPPING AND PICKING UP PASSE G AND PICKING UP PASSENGERS, AND RI ANGE, LEFT INTO P385 DROPPING AND PI G AND PICKING UP PASSENGERS, TURN I G AND PICKING UP PASSENGERS, TURN I G AND PICKING UP PASSENGERS, TURN I	IN RIG G ANI BERT(ENGEI ETURI CKINC LEFT T RIGHT RIGHT	IN TO N3 AND PROCEED TO HAMMARSDALE G UP PASSENGERS, TO WALLERS GARAGE, TOWARDS HAMMARSDALE INDUSTRIAL AREA T TO HAMMARSDALE SHOPPING CENTRE T TO UMLABA VILLAGE, DROPPING AND IN ALONG THE SAME ROUTE DROPPING AND	
		TE TO BE OPERATED STRICTLY IN ACCOR OCIATION – LIMITED TO 37 VEHICLES PER		CE WITH AGREEMENT WITH MPUMALANGA	
12.2	4. PINETC	WN TO SPRINGFIELD PARK.			
	ROAD (M3 N2. TURN INDUSTRI	31) LEFT INTO ST. JOHNS AVENUE (M19), F S LEFT SERVICE ROAD, RIGHT INANDA RO	PROCI	ANDERSON ROAD, RIGHT INTO OLD MAIN EED ALONG M19 TO THE INTERSECTION WIT M21) AND PROCEED TO SPRINGFIELD ND DROP OFF) AND RETURN ALONG THE	Н
		ANKING IS PERMITTED IN SPRINGFIELD A ESIGNATED TAXI STOPS.	ND PA	ASSENGERS MAY ONLY BE PICKED UP AND C	R

		transport Department: Transport Province of KwaZulu-Nata	1	GAZETTE LGKZNG19-2017- AUG REGION: ALL
12.3	PINETOW	N TO DURBAN MARKET.		
	ROAD (M: DURBAN LEFT OFF DUTCH R UP PASSI RETURN ALONG M	31) AN PROCEED TO JOIN PROCEED LEFT TO BRICK THE N3 AT TOLLGATE TO OAD, TURN RIGHT INTO M ENGERS. TO N3 AND PROCEED ALC 13 INTO OLD MAIN ROAD (, INTO HILL STREET, INTO ANDERSON RO INTO M13 AND PROCEED TO JOIN N3 TO FIELD ROAD TO DROP OFF ONLY AND R DROP OFF ONLY. RETURN ONTO N3 ANI ARKET ROAD AND PROCEED TO RANK 12 NG BEREA ROAD SOUTH TO JAN SMUTS (M31)AND TURN LEFT INTO ANDERSON S	DURBAN. UPON ENTERING ETURN INTO N3 AND TURN D PROCEED TO OLD 22 TO DROP OFF AND PICK HIGHWAY AND PROCEED
		O THE RANK IN HILL STRE	== 1.	
	ALTERNA	TIVE 1.		
	ROAD (M ROAD NO	31) AND PROCEED ALONG	NTO HILL STREET, INTO ANDERSON ROA (M31 TO M13 BECOMING JAN SMUTS HIC LD DUTCH ROAD, RIGHT INTO MARKET R IN REVERSE.	GHWAY, LEFT INTO BEREA
12.4	PINETOV	/N TO ISIPINGO		
	GRIMSBY M30/SOU ROAD, LE ROAD, RI PARDY R INTO N2 A ROAD, LE FRAME TA DROPPIN	ROAD, PASS CLAIRWOOD TH COAST ROAD, LEFT IN FT INTO R102 DROPPING GHT INTO OLD MAIN ROAD OAD. RETURN TRIP: RETU AND TAKE LEFT TO N3 TAK FT M31/OLD MAIN ROAD, AXI STOP, TURN LEFT TAK	(I RANK SAME AS UMLAZI NMR UP TO N2 D HOSPITAL TAXI STOP, DROPPING PASS TO PRINCE MCWAYIZENI DRIVE, LEFT INT PASSENGERS, BECOMING JEFFELS ROA D AND RANK AT THE INTERSECTION OF C RN TO M35/OLD MAIN ROAD, TURN RIGH KE LEFT INTO M13, TAKE LEFT EDEN ROA TURN RIGHT INTO ESCOMBE ROAD, DRO E SHEPSTONE ROAD, TURN RIGHT INTO IGHT INTO OLD MAIN ROAD, LEFT ANDEF ET TAXI RANK.	ENGERS-TAKE RIGHT INTO TO OLD SOUTH COAST D, LEFT ALONG JEFFELS DLD MAIN ROAD AND T INTO R102 AND LEFT D, RIGHT M5/ STAPLETON PPING PASSENGERS AT CROMPTON STREET
12.5	ROAD, RI (M19), TU	GHT INTO OLD MAIN ROAD	XI RANK TURN RIGHT INTO HILL STREET, D PICKING UP PASSENGERS, TURN LEFT IE M41 OFF-RAMP INTO PHOENIX HIGHW	AT ST. JOHNS AVENUE
12.6	PINETOW	N TO WESTWOOD MALL V	IA WESTVILLE NORTH.	
	PROCEEL	D TO COWIES HILL JOIN M	9 580 RIGHT INTO ANDERSON ROAD RIGH 13, PICK UP AND DROP OFF ALONG THE I INIVERSITY ROAD / ESSEX TERRANCE IN	ROUTE E.G. WESTVILLE
12.7	PINETOW	N TO UNIVERSITY OF KW/	AZULU NATAL VIA WESTVILLE NORTH.	
	COWIES I STRAIGH CONDITIC	HILL AND JOIN M13, DROP T TO UNIVERSITY WESTVI	GHT INTO ANDERSON, RIGHT INTO OLD N AND PICK UP PASSENGERS AT WESTVIL LLE CAMPUS AND RETURN USING THE S XKING UP OF PASSENGERS OUTSIDE WE XE) ON RETURN TRIP.	LE CENTRÉ AND PROCEED AME ROUTE.

			transport			GAZETTE
2			Transport			LGKZNG19-2017- AUG
	ALASISTIKU	NE SAGHE	Province of KwaZulu-Natal			REGION: ALL
1)	Ар	plication N	Number: APP0091430	2)	Gazette Number: LG	KZNG19-2017-AUG
3)	ID As	plicant: LF NO. 70062 sociation: REET)		4)	Applicant Address: P O BOX 25383 ANGINA DURBAN KWA-ZULU NATAL 3610	
5)		isting Lice NO. 63070	nce Holder: GUMBI TS 25365084	6)	Existing Licence Hol P O BOX 25383 ANGINA PINETOWN KWA-ZULU NATAL 3610	der Address:
7)	Ту	pe of appli	cation: DECEASED TRANSFER	8)	Operating Licence N LGKZN1503001004	umber:
9)	Ve	hicle Type	: MINIBUS	10)	1 X 15 (SEATED) + 0	(STANDING)
11)	Re	gion: DUR	BAN WEST			
12.1		PINETOW	VN TO ISIPINGO			
	FROM PINETOWN HILL STREET TAXI RANK SAME AS UMLAZI NMR UP TO N2, LEFT EXIT 154 LEFT INTO GRIMSBY ROAD, PASS CLAIRWOOD HOSPITAL TAXI STOP, DROPPING PASSENGERS-TAKE RIGHT INTO M30/SOUTH COAST ROAD, LEFT INTO PRINCE MCWAYIZENI DRIVE, LEFT INTO OLD SOUTH COAST ROAD, LEFT INTO R102 DROPPING PASSENGERS, BECOMING JEFFELS ROAD, LEFT ALONG JEFFELS ROAD, RIGHT INTO OLD MAIN ROAD AND RANK AT THE INTERSECTION OF OLD MAIN ROAD AND PARDY ROAD. RETURN TRIP: RETURN TO M35/OLD MAIN ROAD, TURN RIGHT INTO R102 AND LEFT INTO N2 AND TAKE LEFT TO N3 TAKE LEFT INTO M13, TAKE LEFT EDEN ROAD, RIGHT M5/ STAPLETON ROAD, LEFT M31/OLD MAIN ROAD, TURN RIGHT INTO ESCOMBE ROAD, DROPPING PASSENGERS AT FRAME TAXI STOP, TURN LEFT TAKE SHEPSTONE ROAD, TURN RIGHT INTO CROMPTON STREET DROPPING PASSENGERS –TURN RIGHT INTO OLD MAIN ROAD, LEFT ANDERSON ROAD, LEFT STANFIELD LANE, RIGHT HILL STREET TAXI RANK.					
12.2	2	PINETOW	'N TO DURBAN MARKET.			
		ROAD (M3 DURBAN LEFT OFF DUTCH R UP PASSE RETURN ALONG M	4 HILL STREET TAXI RANK, INTO HILL STRI 31) AN PROCEED TO JOIN INTO M13 AND F PROCEED LEFT TO BRICK FIELD ROAD TO 5 THE N3 AT TOLLGATE TO DROP OFF ONL OAD, TURN RIGHT INTO MARKET ROAD AI ENGERS. TO N3 AND PROCEED ALONG BEREA ROA 13 INTO OLD MAIN ROAD (M31)AND TURN TO THE RANK IN HILL STREET.	PROCE DRO LY. RE ND PR .D SOL	EED TO JOIN N3 TO D P OFF ONLY AND RET TURN ONTO N3 AND OCEED TO RANK 122 JTH TO JAN SMUTS H	URBAN. UPON ENTERING TURN INTO N3 AND TURN PROCEED TO OLD TO DROP OFF AND PICK IGHWAY AND PROCEED
		ALTERNA	TIVE 1.			
		ROAD (M3 ROAD NO	1 PINETOWN TAXI RANK, INTO HILL STREE 31) AND PROCEED ALONG (M31 TO M13 BE RTH AND PROCEED TO OLD DUTCH ROAI ALONG THE SAME ROUTE IN REVERSE.	ECOM	ING JAN SMUTS HIGH	WAY, LEFT INTO BEREA



transport Department: Transport

Province of KwaZulu-Natal

GAZETTE LGKZNG19-2017-AUG **REGION: ALL**

12.3 PINETOWN – MPUMALANGA T/SHIP.

	1.1. FROM PINETOWN HILL STREET TAXI RANK TURN RIGHT HILL STREET THEN JOINING ANDERSON ROAD – TURN LEFT AT THE ROBOT INTO OLD MAIN RD, RIGHT INTO M13 PROCEED TO KLOOF TAXI STOP-DROPPING –TO GILLITS TAXI STOP DROPPING AND PICKING UP PASSENGERS- TO EMBERTON TAXI STOP DROPPING AND PICKING UP PASSENGERS –TO POLO PONY TAXI STOP DROPPING AND PICKING UP PASSENGERS JOIN N3-TO CLIFFDALE TAXI STOP DROPPING AND PICKING UP PASSENGERS –ON THE N3 AT THE HAMMARSDALE INTERCHANGE TURN LEFT INTO P385 PASS WALLERS GARAGE TAXI STOP DROPPING AND PICKING UP PASSENGERS-HAMMARSDALE (WEBBER) TAXI STOP DROPPING AND PICKING UP PASSENGERS-CROSS THE BRIDGE TOWARDS MPUMALANGA T/SHIP TURN LEFT TO UNIT 6(H) TAXI STOP DROPPING AND PICKING UP PASSENGERS-TO UNIT 3 (C) TAXI STOP DROPPING AND PICKING UP PASSENGERS UNIT 4(D) TAXI STOP DROPPING AND PICKING UP PASSENGERS-UNIT 1 (A), BACK TO MPUMALANGA TAXI RANK DROPPING AND PICKING UP PASSENGERS AND RETURN TO PINETOWN TAXI RANK ALONG THE SAME ROUTE.
	NB : ROUTE TO BE OPERATED STRICTLY IN ACCORDANCE WITH AGREEMENT WITH MPUMALANGA TAXI ASSOCIATION – LIMITED TO 37 VEHICLES PER DAY.
	1.2 PINETOWN TAXI RANK TO HAMMARSDALE INDUSTRIAL AREA.
	FROM PINETOWN HILL STREET TAXI RANK, RIGHT HILL STREET THEN JOINING ANDERSON ROAD TURN LEFT INTO OLD MAIN RD PROCEED AND TURN RIGHT INTO M13 PASS KLOOF, DROOPING AND PICKING UP PASSENGERS, TO MAYTIME, DROPPING AND PICKING UP PASSENGERS, TO GILLITS DROPPING AND PICKING UP PASSENGERS, TO EMBERTON DROPPING AND PICKING UP PASSENGERS, TO POLO PONY DROPPING AND PICKING UP PASSENGERS- JOINING N3 CLIFFDALE TAXI STOP DROPPING AND PICKING UP PASSENGERS, AND RETURN TO N3 AND PROCEED TO HAMMARSDALE INTERCHANGE, LEFT INTO P385 DROPPING AND PICKING UP PASSENGERS, TO WALLERS GARAGE, DROPPING AND PICKING UP PASSENGERS, TURN LEFT TOWARDS HAMMARSDALE INDUSTRIAL AREA, DROPPING AND PICKING UP PASSENGERS, TURN RIGHT TO HAMMARSDALE SHOPPING CENTRE DROPPING AND PICKING UP PASSENGERS, TURN RIGHT TO UMLABA VILLAGE, DROPPING AND PICKING UP PASSENGERS, RETURN BACK TO PINETOWN ALONG THE SAME ROUTE DROPPING AND PICKING UP PASSENGERS AND RETURN ALONG THE SAME ROUTE DROPPING AND PICKING UP PASSENGERS AND RETURN ALONG THE SAME ROUTE DROPPING AND
	NB : ROUTE TO BE OPERATED STRICTLY IN ACCORDANCE WITH AGREEMENT WITH MPUMALANGA TAXI ASSOCIATION – LIMITED TO 37 VEHICLES PER DAY.
	FROM PINETOWN HILL STREET TAXI RANK TURN RIGHT INTO HILL STREET, JOINING ANDERSON ROAD, RIGHT INTO OLD MAIN ROAD PICKING UP PASSENGERS, TURN LEFT AT ST. JOHNS AVENUE (M19), TURN LEFT INTO N2, INTO THE M41 OFF-RAMP INTO PHOENIX HIGHWAY AND PROCEED TO HILL STREET TAXI RANK IN REVERSE.
12.5	4. PINETOWN TO SPRINGFIELD PARK.
	FROM HILL STREET TAXI RANK INTO HILL STREET, INTO ANDERSON ROAD, RIGHT INTO OLD MAIN ROAD (M31) LEFT INTO ST. JOHNS AVENUE (M19), PROCEED ALONG M19 TO THE INTERSECTION WITH N2. TURNS LEFT SERVICE ROAD, RIGHT INANDA ROAD (M21) AND PROCEED TO SPRINGFIELD INDUSTRIAL PARK ALONG PALMFIELD ROAD (PICK UP AND DROP OFF) AND RETURN ALONG THE SAME ROUTE TO PINETOWN IN REVERSE.

NB: NO RANKING IS PERMITTED IN SPRINGFIELD AND PASSENGERS MAY ONLY BE PICKED UP AND OR SET AT DESIGNATED TAXI STOPS.

		transport Department: Transport Province of KwaZulu-Natal		GAZETTE LGKZNG19-2017- AUG REGION: ALL	
1)	Application N	Number: APP0091452	2)	Gazette Number: LGKZNG19-2017-AUG	
3)	Applicant: KI ID NO. 30010 Association:		4)	Applicant Address: P O BOX 529 IMPENDLE P O IMPENDLE KWA-ZULU NATAL 3227	
5)	Existing Lice ID NO. 38080	ence Holder: MA DLOMO 45277087	6)	Existing Licence Holder Address: 245 MBHENSE STREET KWAMEVANA, HOWICK KWAZULU-NATAL KWA-ZULU NATAL 3290	
7)	Type of appli	ication: DECEASED TRANSFER	8)	Operating Licence Number: LKNKZN011293	5
9)	Vehicle Type	: NOT AVAILABLE	10)	1 X 15 (SEATED) + 0 (STANDING)	
11)	Region: UMC	BUNGUNDLOVU			
	From Sawongo, Inguga Location operate as per route (1) all the way to Pietermaritzburg, turn right into (M50) Newport Drive from (M70) Edendale Road, the proceed into Ring Road, proceed to Murray Road, turn left into Downes Road, turn right into Market Road, proceed into (N3) Freeway (East Bound) and pass the following locations: Ashburton, Umlaas Road, Camperdown, Cato-Ridge, Peace valley, turn left into (M13) Freeway, proceed till pass Polo Pony, Hillcrest turn off, Gillits, Kloof, drop off passengers only, turn left into (M31) Old N Road in Pinetown, drop off passengers only, turn right into Crompton Street, turn left to rejoin (M13) Freeway towards East then proceed left into (N3) Durban, proceed, pass Westville, Pavillion, Sherwood, turn left into (Berea Road North to off-load only along the route, proceed into (M13), Old Dutch Road, offload passengers a Engen Service Station, turn right into Market Road, turn right into Smith Street, left into Sydney Road, turn left into Moore Road, turn left into Rank (59B), i Durban Return: From Rank (59B) in Durban, turn left into Moore Road, turn right into Williams Road, turn right into Moore Ro turn right and proceed into Warwick Avenue, pass Market and turn left into Cannongate Road, proceed into (Freeway (West Bound), pass Marrianhill Toll Plaza, follow forward route all the way back to Impendle Taxi Ra Inguga Location				iin 13) I,
12.2	Forward R From Impe then opera Location, o Makhuzen proceed to right into u turn left int Return Ro From Bulw	endle Taxi Rank, turn right into Mafahlen ate as per route (29), cross Inzinga Bridg cross Umkhomazi Bridge, turn left into (F i , then return along the same road till tu i, Brotheni, turn left into (P247) cross Un p pick up at Solokohlo Location, along the innamed Road leading to KwaHlanganar to (R617) Bulwer Road, proceed, turn left ute:	i Street, turn le, turn left a 2128), leadin rn left into (F nkhomazane e route, turn ni Clinic, dro t into Bulwei ver Road, op	perate as per forward back to Impendle District ar	er 28), ıd,
	Return Ro From Bulw	ute: ver Taxi Rank, turn right into (R617) Bulv	ver Road, op	perate as per forward back to Impendle Dist	rict a

		transport Department: Transport Province of KwaZulu-Natal		GAZETTE LGKZNG19-2017- AUG REGION: ALL
12.3	Forward F From Impo as per rou Bushside, pass Hime Main Road Alternative From P12 leading to route (33) Return Ro From Und	endle Taxi Rank, turn right into Mafahleni ite (29), till cross Inzinga Bridge, turn right Ngqiya, Mkhomazana, turn right into (P2 eville, turn left into (R617), turn left into Ol d Taxi Rank in Underberg e Route 7 at Imbaliyezwe, KwaMgodi, turn left into Swamp, pick up and then return along the all the way to Underberg pute lerberg Taxi Rank situated in Old Main Ro into P126 Sani Road, proceed s per forwa	and operate as per route (31) till p 52), turn left into (P27), Then proce d Main Road, turn right into Old Ma (D1225), leading to (Imbaliyezwe e same road till turn left to rejoin (F ad, turn left into Old Main Road, p	bass (P247), Broteni Store, eed into (P126) Sani Road, ain Road, turn right into Old in), turn left into (D1234), P127), then operate as per roceed straight into (R617),
12.4	Forward F From Swa (P127), or then opera Return Ro From Impo	amp operate along (A1869), turn left into (turn right into (P127), or turn right into(D ate as per route (34) all the way to Impend	225), leading to (Embaliyezwe – i lle Taxi Rank Street, turn right into (P130), turn	n), turn right into (P127), right into (P127), then
12.5	-	R SERVICE endle Taxi Rank to point within province c	f KZN only. No picking up or settin	ng down of passengers en

2	transport Department: Transport Province of KwaZulu-Natal		GAZETTE LGKZNG19-2017- AUG REGION: ALL
1)	Application Number: APP0091462	2)	Gazette Number: LGKZNG19-2017-AUG
3)	Applicant: BG MANQELE ID NO. 8407090507087 Association: NTUZUMA TAXI ASSOCIATION	4)	Applicant Address: 70E TASHMIRA GARDENS PHOENIX 4068
5)	Existing Licence Holder: WM ZUMA ID NO. 6401105723088	6)	Existing Licence Holder Address: 133 AVOCA HILLS DRIVE AVOCA HILLS, DURBAN KWA ZULU NATAL 4001
7)	Type of application: NORMAL TRANSFER	8)	Operating Licence Number: LGKZN1403000946
9)	Vehicle Type: MINIBUS	10)	1 X 15 (SEATED) + 0 (STANDING)
11)) Region: GREATER NORTH		
12.	.1 NTUZUMA TO PHOENIX (UMHLANGA) FROM THE STARTING POINT (ITHENDELE DRIV ALONG ANY OF THE INNER CIRCLE ROUTES 1 DRIVE LEFT INTO NTUZUMA ACCESS ROAD INT HIGHWAY RIGHT INTO INTO M41 LEFT INTO UM INTO TANAGER WAY RIGHT INTO LAGOON DRIV RAMP TO THE M4 RIGHT INTO ARGYLE ROAD L PROCEED TO THE RANK (S) AS PER ANY OF TH THE M25 LEFT INTO THE N2 RIGHT INTO THE M	TO 4 WITH FO INDUST IHLANGA F VE RIGHT .EFT INTO 1E ROUTE:	IN NTUZUMA TOWNSHIP ALONG ITHENDELE RIAL PARK ROAD LEFT INTO PHOENIX ROCKS DRIVE INTO LIGHTHOUSE ROAD LEFT INTO LIGHT HOUSE ROAD LEFT INTO AN ON UMGENI ROAD LEFT INTO UMGENI ROAD AND S (1.1 TO 1.5) ALTERNATIVE ROUTE ALONG
12.	 KWAMASHU TO NTUZUMA FROM KWAMASHU MAIN TAXI RANK ON MALAN ROAD, INTO ITHENDELE DRIVE AND PROCEED TO THE RANK ON ITHENDELE DRIVE NEAR BHE 6.1.1 ALTERNATIVE ROUTE FROM KWAMASHU MAIN TAXI RANK ON MALAN ROAD, INTO UNDIYAZANA GROVE, INTO INGCE UMBHALANE, RIGHT INTO IHOBHE AVENUE, LE INNER CIRCLE ROUTES WITHIN NTUZUMA TAKI NEAR BHEKUZULU DROVE. 6.2. BESTER'S TAXI RANK TO NTUZUMA FROM BESTER'S TAXI RANK, LEFT INTO NTUZU PROCEED TO ANY OF THE INNER CIRCLE ROU' ITHENDELE DRIVE AND BHEKUZULU DRIVE TAXI 6.3. KWAMASHU CROSSROADS TO NTUZUMA FROM KWAMASHU CROSSROADS TAXI RANK, I HIGHWAY (M25), LEFT INTO NTUZUMA ACCESS TO ANY OF THE INNER CIRCLE ROUTE(S) 1 TO BHEKUZULU DRIVE TAXI RANK. 	TO THE IN EKUZULU I IDELA ROA BO DRIVE FT INTO IT E-OUT ANI IMA ACCE: TE(S) 1 TC XI RANK. LEFT INTO ; ROAD, RI	INÉR CIRCLE ROUTES WITHIN NTUZUMA AND DRIVE. AD, INTO BHEJANE ROAD, LEFT INTO NYALA , RIGHT INTO IBHUCU DRIVE, RIGHT INTO THENDELE DRIVE AND PROCEED TO THE D TO THE END POINT ON ITHENDELE DRIVE SS ROAD, RIGHT INTO ITHENDELE DRIVE AND 0 4 ABOVE, AND TO THE END POINT ON MALANDELA ROAD, LEFT INTO KWAMASHU GHT INTO ITHENDELE DRIVE AND PROCEED

	transport	GAZETTE
R	Department: Transport	LGKZNG19-2017- AUG
	Province of KwaZulu-Natal	REGION: ALL
12.3	(S) 1 TO 4 ABOVE INTO NTUZUMA ACESS ROA COAST ROAD INTO UMGENI ROAD (PROCEED	ANOZAZA SHOPPING CENTRE ALONG ANY OF ROUTES D RIGHT INTO KWAMASHU HIGHWAY (M25) INTO NORTH TO SOLDIER'S WAY AND TO SOLDIER'S WAY TAXI RANK GHT INTO WARWICK AVENUE INTO CENTENARY ROAD ANK.
	INNER CIRCLE ROUTES WITHIN NTUZUMA AS	ANOZAZA SHOPPING CENTRE ALONG ANY OF THE PER ROUTES 1 TO 4 ABOVE INTO KWAMASHU HIGHWAY ROAD (M21) INTO SEA COW LAKE ROAD RIGHT INTO END POINTS AS IN 1.1 ABOVE.
		KWAMASHU HIGHWAY (M25 RIGHT INTO THE N2 LEFT O UMGENI ROAD (M19) ALONG UMGENI ROAD AND
	N2 LEFT INTO THE N3 ALONG THE N3 INTO OL	O KWAMASHU HIGHWAY RIGHT INTO THE N2 ALONG THE D DUTCH ROAD (LEFT INTO CENTENARY ROAD AND OR INTO ALICE STREET RIGHT INTO SOLDIER'S WAY AND
	ROAD INTO UMGENI ROAD LEFT INTO ARGYLE RIGHT INTO BAY TERRACE RIGHT INTO STAND SOLDIER'S WAY RIGHT INTO QUEEN STREET I	O KWAMASHU HIGHWAY (M25) INTO NORTH COAST E ROAD RIGHT INTO BRICKHILL ROAD INTO POINT ROAD GER STREET LEFT INTO ORDNANCE ROAD LEFT INTO RIGHT INTO FIELD STREET AND PROCEED TO SOLDIER'S IGHT INTO WARWICK AVENUE INTO CENTENARY ROAD ANK.
12.4	ANY OF THE INNER CIRCLE ROUTES 1 TO 4 W LEFT INTO NTUZUMA ACCEDD ROAD RIGHT IN N2 ALONG THE N2 LEFT INTO INANDA ROAD (M	RIVE NEAR KWANOZAZA SHOPPING CENTRE ALONG ITHIN NTUZUMA TOWNSHIP ALONG ITHENDELE DRIVE ITO KWAMASHU HIGHWAY (M25) TURN RIGHT INTO THE M21) OFF RAMP RIGHT INTO UMGENI ROAD (M19) INTO ST LEFT INTO MOODIE STREET RIGHT INTO HILL STREET TREET.
	FROM THE STARTING POINT ABOVE ALONG T	HE ROUTES INDICATED ABOVE RIGHT INTO THE N2 GHT INTO OLD MAIN ROAD RIGHT INTO MOODIE STREET HE END POINT ON HILL STREET.
	FROM THE STARTING POINT ABOVE ALONG THE ROAD (M19) ALONG THE M19 RIGHT INTO OTT REGENT STREET RIGHT INTO CHELSEA AVEN ROAD RIGHT INTO OLD MAIN ROAD RIGHT INT INTO KYALAMI ROAD INTO CIRCUIT ROAD LEF	HE ROUTES INDICATED ABOVE RIGHT INTO UMGENI O VOLEK ROAD LEFT INTO SHEPSTONE ROAD LEFT INTO UE LEFT INTO CHELSEA AVENUE LEFT INTO ESCOM O TRAFFORD ROAD LEFT INTO HILLCLIMB ROAD LEFT T INTO MALCOLM ROAD LEFT INTO ALBERT ROAD LEFT ROAD RIGHT INTO MOODIE STREET RIGHT INTO HILL N HILL STREET.
12.5	NTUZUMA TO VERULAM	
	ALONG ANY OF THE INNER CIRCLE ROUTES W LEFT INTO NTUZUMA ACCESS ROAD RIGHT IN	/E TAXI RANK) NEAR KWANOZAZA SHOPPING CENTRE /ITHIN NTUZUMA TOWNSHIP ALONG ITHENDELE DRIVE TO KWAMASHU HIGHWAY (M25) ALONG THE M25 LEFT NTRE ALONG R102 RIGHT INTO WICK STREET LEFT INTO OVED TAXI RANK ON IRELAND STREET.
		JMA ACCESS ROAD INTO INDUSTRIAL PARK ROAD LEFT PROCEED TO VERULAM AS PER THE ABOVE ROUTE.
	RESTRICTION: NO PICKING UP OF PASSENGE	RS ON PHOENIX HIGHWAY.

		transport Department: Transport Province of KwaZulu-Nat	al	GAZETTE LGKZNG19-2017- AUG REGION: ALL
12.6	ROAD INT ROAD ALC ALONG A	O NORTH COAST ROAD I ONG NTUZUMA ACCESS I NY OF THE INNER CIRLE	RIGHT INTO FIELD STREET INTO ALBERT S NTO KWAMASHU HIGHWAY (M25) LEFT INT ROAD RIGHT INTO ITHENDELE DRIVE AND ROUTES WITHIN NTUZUMA.	TO NTUZUMA ACCESS PROCEED TO NTUZUMA
	ALBERT S AND PRO FROM SO CANONG/ LEOPOLD	STREET INTO UMGENI RO CEED TO THE END POINT LDIER'S WAY TAXI RANK ATE ROAD OR FROM CEN STREET INTO CANONGA	NK RIGHT INTO MARKET ROAD LEFT INTO AD INTO NORTH COAST ROAD INTO KWAM ALONG ROUTES IN 5.1 ABOVE. RIGHT INTO FIELD STREET LEFT INTO LEC ITENARY ROAD TAXI RANK RIGHT INTO MA TE ROAD INTO THE WESTERN FREEWAY (AND PROCEED TO THE END POINT ALONG	IASHU HIGHWAY (M25) OPOLD STREET INTO RKET ROAD RIGHT INTO N3) INTO THE N2 LEFT
12.7	FROM NT	UZUMA TAXI RANK THEN NINNER CIRCLE AND NTU	ITHENDELE DRIVE TAXI RANK NEAR ENGI IZUMA ACCESS ROAD PICK AND DROP ANI ARD TURN RIGHT TO IQOLA ROAD STRAIG	NE GARAGE ALONG D RETURN NTUZUMA
	STREET 1 TO BHEJA LANE TUF	TURN LEFT IBULULU AVEI ANE STREET , TURN RIGH RN RIGHT UNOGWAJA ST	I ISIMBA AVENUE, TURN LEFT UFUDU,TUR NUE TURN RIGHT IMVUMI CRESCENT TURN IT INGWE LANE, TURN RIGHT INGWE LANE REET DOWN TO BRIDGE CITY PARKING TU E PICK AND RETURN ALONG THE SAME RO	N RIGHT AT THE ROBOT , TURN RIGHT IMBABALA IRN RIGHT INKUNZANA

				transport Department: Transport Province of KwaZulu-Natal		GAZETTE LGKZNG19-2017- AUG REGION: ALL
1))	Applica	tion	Number: APP0091467	2)	Gazette Number: LGKZNG19-2017-AUG
3)		ID NO.	77052	M MTHALANE 275290085 : NOT AVAILABLE	4)	Applicant Address: PO BOX 1699 PIETERMARITZBURG KWAZULU NATAL 3200
5)				ence Holder: NOT APPLICABLE APPLICABLE	6)	Existing Licence Holder Address: NOT APPLICABLE
7))	Type of	appl	ication: NEW OPERATING LICENCE	8)	Operating Licence Number: NOTAVAILABLE
9))	Vehicle	Туре	: OTHER	10)	1 X 9 (SEATED) + 0 (STANDING)
1	1)	Region	: UMC	GUNGUNDLOVU		
12	2.1	NOF	RTHD	ALE SCHOOL ROUTES		
		U-TU NQC PICH TUR ROA TUR N36 TO N TUR LEF RIGI MKF LEF TO N STR RIGI DRE	JRN (DMFI (UP) DPI DPI DPI DPI DPI DPI DPI DPI DPI DPI	GO STRAIGHT, TURN LEFT TO KWAZI R ROAAD GO STRAIGHT TO YELLOWOOL ONE AT 170 Q1 ROAD MAKE A U-TURN FT TO Q7, TURNRIGHT TO PHEZULU R CK UP TWO AT 1577 N41 ROAD, GO STI GHT TO N31 ROAD GO STRAIGHT, TUR D PICK UP ONE AT 1114 N36 ROAD, MA COAD GO STRAIGHT TURN LEFT TO PH GHT TO WILLOWFOUNTAIN ROAD GO S BHELE ROAD GO STRAIGHT AND PICK SIKALE ROAD, TURN LEFT TO MTHOMI TALIBOMBO ROAD, LEFT TO MKHIWAN NE ROAD AND 410 MKHIWANE ROAD, G MATHUNGU ROAD, TO SLANGSPRUIT ALEXANDER ROAD, LEFT TO CHIEF AL CR LARCH STREET, RIGHT TO BULWER TURN RIGHT TO CHOTA MOTALA ROA O GHANDI ROAD, TURN LEFT TO BALH/	Road, Tuf D Road, T And Go I Oad, Tur Raight, T N Right 1 Ke A U-Ti Ezulu RC Straight UP AT 204 Bothi Ro Bothi	CK UP ONE KID AT 3118 NDLOVU ROAD MAKE A RN RIGHT TO NTENGU ROAD, TURN LEFT TO TURN LEFT TO Q7, GO STRAIGHT TO Q1 AND BACK TO Q7, TURN RIGHT TO Q7 GO STRIGHT, RN LEFT TO N42 ROAD, TURN RIGHT TO N41 TURN LEFT TO PHEZULU ROAD, GO STRAIGHT TO N37 ROAD, GO STRAIGHT TURN LEFT TO 'URN, TURN RIGHT TO N37 ROAD, TURN LEFT OAD, LEFT TO NOZULU ROAD, GO STRAIGHT T TO FJ SITHOLE ROAD, TURN RIGHT TO '48 MBHELEBHELE ROAD GO STRAIGHT TURN DAD, TURN RIGHT TO MKHAMBA ROAD, TURN PICK UP THREE AT 505 MKHIWANE ROAD, 508 GHT AND TURN RIGHT AT SIKALI ROAD, TURN O PENTRICH ROAD, RIGHT TO GEERE STREET, LEFT ', TURN LEFT TO ECHO ROAD, TO MASUKWANE 'RAIGHT TURN LEFT BOMBAY ROAD TURN /AY, TURN RIGHT TO JUPITER ROAD, RIGHT TO AD AND DROP OFF THE LEARNERS AT REGINA

			transport Department: Transport Province of KwaZulu-Natal			GAZETTE LGKZNG19-2017- AUG REGION: ALL
1		•	lumber: APP0091468	2)	Gazette Number: LG	KZNG19-2017-AUG
	ID	NO. 62102	M MAZIBUKO 15482083 GLENWOOD TAXI ASSOCIATION	4)	Applicant Address: 42 CORA ROAD NORTHDALE PMBURG KWA ZULU NATAL 3201	
			nce Holder: NOT APPLICABLE APPLICABLE	6)	Existing Licence Hol NOT APPLICABLE	lder Address:
7)	Ту	pe of appli	cation: NEW OPERATING LICENCE	8)	Operating Licence N	umber: NOTAVAILABLE
9)	Ve	hicle Type	: MINIBUS	10)	1 X 15 (SEATED) + 0	(STANDING)
11)	Re	gion: UMG	GUNGUNDLOVU			
12.1		TAMBOVI	LLE TERMINUS TO FREEDOM SQUARE TE	RMIN	JS NO.2 PMB.	
		INWARD	ROUTE.			
	FROM TAMBOVILLE TERMINUS INTO GL11-18,G11-19, INTO GL11-41,G11-35, INTO GL11-39 INTO GL1-3 ONTO BISHOPSTOWE ROAD INTO MANNING AVENUE RIGHT INTO EAST STREET, LEFT INTO CHURCH STREET, TO FREEDOM SQUARE TERMINAS NO.2.					
	OUTWARD ROUTE.					
	FROM FREEWAY SQUARE TERMINUS NO.2 INTO OLD MARKET STREET LEFT INTO LONG MARKET STREET, LEFT INTO MURPHY STREET, RIGHT INTO CHURCH STREET, RIGHT INTO EAST STREET, LEF INTO MANNING AVENUE INTO BISHOPSTOWE ROAD, INTO GL 11-31,GL11-35,GL11-41,GL11-31,GL11-19 TO TAMBOVILLE TERMINUS AT GL11-18					NTO EAST STREET, LEFT
12.2		GLENWO	OD TERMINUS - LES VAN WYK TO FREEDO	DM SQ	UARE NO.2 PMB.	
		INWARD ROUTE.				
			ENWOOD TERMINUS ON LES VAN WYK IN TO EAST STREET, LEFT INTO CHURCH ST			
		OUTWARD ROUTE.				
		STREET, I	EEDOM SQUARE TERMINUS NO.2 INTO OL LEFT INTO MURPHY STREET, RIGHT INTO INING AVENUE INTO BISHOPSTOWE ROAI	CHUF	RCH STREET, RIGHT I	NTO EAST STREET, LEFT

		transport Department: Transport Province of KwaZulu-Natal		GAZETTE LGKZNG19-2017- AUG REGION: ALL	
1)	Ар	plication Number: APP0091481	2)	Gazette Number: LGKZNG19-2017-AUG	
3)	ID I	plicant: KW GWALA NO. 8110025453084 sociation: SWAYIMANA TAXI ASSOCIATION	4)	Applicant Address: P O BOX 21 WARTBURG KWAZULU NATAL 3233	
5)		isting Licence Holder: NOT APPLICABLE NO. NOT APPLICABLE	6)	Existing Licence Holder Address: NOT APPLICABLE	
7)	Тур	pe of application: NEW OPERATING LICENCE	8)	Operating Licence Number: NOTAVAILABLE	
9)	Veł	hicle Type: MINIBUS	10)	1 X 14 (SEATED) + 0 (STANDING)	
11)	Reg	gion: UMGUNGUNDLOVU			
12.1		SWAYIMANE TO PIETERMARITZBURG.			
		OUTBOUND ROUTE: FROM APPROVED TAXI RANK / INTO R33 INTO GREYTOWN RD, INTO CHURCH STR BERG ST TO CHURCH ST RANK NO.5.			
		INBOUND ROUTE: FROM CHURCH ST RANK NO 5 IN RD, INTO R33 RIGHT INTO R614 INTO P423 TO APPF			
12.2	:	SWAYIMANE TO DURBAN VIA HAMMERSDALE AND	PINET	OWN.	
	OUTBOUND FROM: APPROVED TAXI RANK AT SWAYIMANE, LEFT INTO P423 LEFT INTO NAGEL DAM R (MR1-3), RIGHT INTO R 103 INTO KELLY RD TO APPROVED TAXI RANK AT HAMMERSDALE DROP OFF PASSENGERS. NO PICKING UP AT HAMMERSDALE. RETURN TO R 103 RIGHT ONTO N3, LEFT AT M13 TAKE PINETOWN / WESTMEAD OFF RAMP, LEFT INTO OLD MAIN RD, RIGHT INTO MOODIE ST, RIGHT INTO HILL ST, LEFT INTO LINK RD TO APPROVED TAXI RANK AT PINETOWN. DROP OFF ONLY NO PICKING UP AT PINETOWN. INTO CHAPEL ST, RIGHT INTO CROMPTON ST, LEFT INTO M13, INTO N3, LEFT INTO M4, RIGHT INTO MARKET RD, RIGHT INTO UNIVERSITY AVE, RIGHT INTO LANCERS RD TO APPROVED RANK IN DURBAN, LANCERS RD RANK.				
		INBOUND FROM: LANCERS RD RANK DURBAN, LEFT INTO WARWICK AVE, LEFT ONTO N3 NORTHBOUND, TAKE CATO RIDGE OFF RAMP, RIGHT INTO R 103, LEFT INTO NAGEL DAM RD, RIGHT INTO P423 TO APPROVED TAXI RANK IN SWAYIMANE. DROP OFF ON ROADS D1017, D457, D 1019 AND D1013 IN SWAYIMANE PERMITTED.			
		ALTERNATIVE INBOUND ROUTE:			
		FROM LANCERS RD RANK DURBAN, LEFT INTO WA RAMP AT GREYTOWN RD PIETERMARITZBURG INT LEFT INTO D599 TO APPROVED TAXI RANK AT SWA	O R33	RIGHT INTO R614 RIGHT INTO WINDYHILL RD	
12.3		WARTBURG TO DALTON.			
		FROM APPROVED TAXI RANK IN WARTBURG INTO NOODSBURG RD LEFT INTO DALTON TO APPROVE			
		INBOUND ROUTE.			
		FROM APPROVED TAXI RANK AT DALTON, INTO NC TO APPROVED TAXI RANK AT WARTBURG.	ODSE	URG RD INTO D681INTO R614 INTO MILL RD	
12.4		WARTBURG TO NEW HANOVER			
		OUTBOUND ROUTE: FROM APPROVED TAXI RANK ARIGHT INTO SCHROEDER'S RD, LEFT INTO R 33 LEI			
		INBOUND ROUTE: FROM APPROVED TAXI RANK AT INTO R 614, INTO MILL RD TO APPROVED TAXI RAN			



transport Department: Transport Province of KwaZulu-Natal

GAZETTE

LGKZNG19-2017-AUG REGION: ALL

12.5 WARTBURG TO PIETERMARITZBURG OUTBOUND ROUTE: FROM APPROVED TAXI RANK AT WARTBURG INTO MILL RD, LEFT INTO R614, LEFT INTO R33 INTO OLD GREYTOWN RD, INTO CHURCH ST, LEFT INTO MARKET ST RANK DROP OFF AT MARKET RANK, LEFT INTO LONG MARKET ST, LEFT INTO RETIEF ST, RIGHT INTO BERG ST TO CHURCH ST RANK NO 5 BELOW EAST ST. INBOUND ROUTE: FROM CHURCH ST RANK NO 5 INTO EAST ST, INTO CHURCH ST, INTO GREYTOWN RD, INTO R33 RIGHT INTO R614 TO APPROVED TAXI RANK AT WARTBURG.

	transport Department: Transport Province of KwaZulu-Natal		GAZETTE LGKZNG19-2017- AUG REGION: ALL		
1)	Application Number: APP0091482	2)	Gazette Number: LGKZNG19-2017-AUG		
3)	Applicant: KW GWALA ID NO. 8110025453084 Association: SWAYIMANA TAXI ASSOCIATION	4)	Applicant Address: P O BOX 21 WARTBURG KWAZULU NATAL 3233		
5)	Existing Licence Holder: NOT APPLICABLE ID NO. NOT APPLICABLE	6)	Existing Licence Holder Address: NOT APPLICABLE		
7)	Type of application: NEW OPERATING LICENCE	8)	Operating Licence Number: NOTAVAILABLE		
9)	Vehicle Type: MINIBUS	10)	1 X 14 (SEATED) + 0 (STANDING)		
11)	Region: UMGUNGUNDLOVU				
12.1	SWAYIMANE TO DURBAN VIA HAMMERSDALE A	ND PINET	OWN.		
	OUTBOUND FROM: APPROVED TAXI RANK AT S (MR1-3), RIGHT INTO R 103 INTO KELLY RD TO A PASSENGERS. NO PICKING UP AT HAMMERSDA TAKE PINETOWN / WESTMEAD OFF RAMP, LEF INTO HILL ST, LEFT INTO LINK RD TO APPROVE PICKING UP AT PINETOWN. INTO CHAPEL ST, R LEFT INTO M4, RIGHT INTO MARKET RD, RIGHT APPROVED RANK IN DURBAN, LANCERS RD RA	APPROVE ALE. RET I INTO OL D TAXI RA IGHT INTO INTO UNI	D TAXI RANK AT HAMMERSDALE DROP OFF URN TO R 103 RIGHT ONTO N3, LEFT AT M13 D MAIN RD, RIGHT INTO MOODIE ST, RIGHT NK AT PINETOWN. DROP OFF ONLY NO D CROMPTON ST, LEFT INTO M13, INTO N3,		
	INBOUND FROM: LANCERS RD RANK DURBAN, LEFT INTO WARWICK AVE, LEFT ONTO N3 NORTHBOUND, TAKE CATO RIDGE OFF RAMP, RIGHT INTO R 103, LEFT INTO NAGEL DAM RD, RIGHT INTO P423 TO APPROVED TAXI RANK IN SWAYIMANE. DROP OFF ON ROADS D1017, D457, D 1019 AND D1013 IN SWAYIMANE PERMITTED.				
	ALTERNATIVE INBOUND ROUTE:				
	FROM LANCERS RD RANK DURBAN, LEFT INTO RAMP AT GREYTOWN RD PIETERMARITZBURG LEFT INTO D599 TO APPROVED TAXI RANK AT S	INTO R33	RIGHT INTO R614 RIGHT INTO WINDYHILL RD		
12.2	WARTBURG TO GREYTOWN.				
	OUTBOUND FROM: APPROVED TAXI RANK IN W NOODSBURG RD, LEFT INTO KHAMANZI RD, RIG APPROVED TAXI RANK IN GREYTOWN.				
	INBOUND FROM: APPROVED TAXI RANK IN GRE RD, INTO NOODSBURG RD, INTO D681, INTO R6 WARTBURG.				
12.3	WARTBURG TO DALTON.				
	FROM APPROVED TAXI RANK IN WARTBURG IN NOODSBURG RD LEFT INTO DALTON TO APPRO				
	INBOUND ROUTE.				
	FROM APPROVED TAXI RANK AT DALTON, INTO TO APPROVED TAXI RANK AT WARTBURG.	NOODSE	URG RD INTO D681INTO R614 INTO MILL RD		
12.4	WARTBURG TO NEW HANOVER				
	OUTBOUND ROUTE: FROM APPROVED TAXI RA RIGHT INTO SCHROEDER'S RD, LEFT INTO R 33				
	INBOUND ROUTE: FROM APPROVED TAXI RANK INTO R 614, INTO MILL RD TO APPROVED TAXI I				



transport Department: Transport Province of KwaZulu-Natal

GAZETTE

LGKZNG19-2017-AUG REGION: ALL

12.5 WARTBURG TO PIETERMARITZBURG OUTBOUND ROUTE: FROM APPROVED TAXI RANK AT WARTBURG INTO MILL RD, LEFT INTO R614, LEFT INTO R33 INTO OLD GREYTOWN RD, INTO CHURCH ST, LEFT INTO MARKET ST RANK DROP OFF AT MARKET RANK, LEFT INTO LONG MARKET ST, LEFT INTO RETIEF ST, RIGHT INTO BERG ST TO CHURCH ST RANK NO 5 BELOW EAST ST. INBOUND ROUTE: FROM CHURCH ST RANK NO 5 INTO EAST ST, INTO CHURCH ST, INTO GREYTOWN RD, INTO R33 RIGHT INTO R614 TO APPROVED TAXI RANK AT WARTBURG.

	transport Department: Transport Province of KwaZulu-Natal		GAZETTE LGKZNG19-2017- AUG REGION: ALL
1)	Application Number: APP0091495	2)	Gazette Number: LGKZNG19-2017-AUG
3)	Applicant: B MAVUNDLA ID NO. 4812230534087 Association: BHEKITHEMBA TAXI ASSOCIATION	4)	Applicant Address: BB 547 UMLAZI 93 MBOPHACIRCLE P O UMLAZI KWA-ZULU NATAL 4066
5)	Existing Licence Holder: SL GUMEDE ID NO. 5409015426081	6)	Existing Licence Holder Address: 2080 KWA-MAKHUTHA P O AMANZIMZIMTOTI DURBAN KWA-ZULU NATAL 4126
7)	Type of application: NORMAL TRANSFER	8)	Operating Licence Number: LGKZN1203000941
9)	Vehicle Type: MINIBUS	10)	1 X 15 (SEATED) + 0 (STANDING)
11)	Region: NINGIZMU 2		
12.1	FROM CC SECTION TAXI RANK INTO SOUTH SF PROCEED TO M.R. 60 AND TURN LEFT INTO AND ISIPINGO OR PROSPECTON AS PER ROUTES 6. REVERSE.	D ALONG	UMBUMBULU ROAD (M 35) AND PROCEED TO
12.2	FROM AA SECTION TAXI RANK INTO DINIZULU (DINGANE AVENUE, RIGHT INTO NGWENYA GRO MPONGELE LANE AND PROCEED TO SIMELANE LEFT INTO 2103 TO MR 60 AND LEFT INTO UMBL 1.	OVE, LEF DRIVE. E	T INTO BOYI SIMELANE AVENUE, LEFT INTO NTER SOUTH SPINAL ROAD, LEFT INTO 2104,
12.3	FROM M 35, LEFT INTO OLD MAIN ROAD, LEFT I AVENUE AND PROCEED TO ISIPINGO TAXI RANI REVERSE.		
12.4	FROM M35, LEFT INTO OLD MAIN ROAD, RIGHT PROCEED INTO PROSPECTON ROAD, RIGHT IN PROSPECTON ROAD AND PROCEED, INTO OLD FORWARD ROUTE IN REVERSE.	TO AVENU	JE EAST, RETURN AND TURN RIGHT INTO

		transport Department: Transport Province of KwaZulu-Natal		GAZETTE LGKZNG19-2017- AUG REGION: ALL
12.5	CONDITIO	DNS		
		NGERS MAY BE PICKED UP AND/OF VHICH WILL EXCLUDE BUS STOPS.	SET DOWN ONLY AT DESIGNAT	TED TAXI RANKS OR TAXI
		OR RANKING ON PRIVATE PROPER ION OF THE LANDLORD, A COPY OF		
	ROUTE, A	UT HAVING ENTERED INTO AN AGR AS CONTEMPLATED IN SECTION 88(F PASSENGERS ON SUCH ROUTE IS SUPPLIED TO THE BOARD.	2)(B) OF ACT 22 OF 2000, THE PI	CKING UP AND SETTING
	IN THE DI	IKS, WHETHER ON STREET OR OFF EMARCATED AREA MAY OCCUPY TH TED HOLDING AREAS.		
	MUNICIP	PERMITS OR LETTERS OF AUTHORI AL AREAS, IN PARTICULAR MAJOR 1 HAL DESTINATIONS.		
	HAS BEE SHOULD DUE TO I THE BOA	LOCATION OF ANY ROUTE OR POR N APPROVED AND ALLOCATED IN G IT TRANSPIRE THAT THE ROUTE OF T HAVING BEEN APPROVED BASED RD OR AS A RESULT OF AN ERROR ED TO THE BOARD FOR CORRECTIO	OOD FAITH AND THAT SUCH RC R PORTION THEREOF WILL, OR H ON INCORRECT OR FALSE INFO . IN SUCH INSTANCE THE OPER.	DUTE WILL BE INVALID HAS CAUSED CONFLICT DRMATION SUPPLIED TO
		EHICLE MUST BE COVERED BY MOT	OR VEHICLE INSURANCE AS WE	ELL AS PERSONAL
12.6	CONDITIO	ONS - BHEKITHEMBA TAXI ASSOCIA	TION	
		NGERS MAY BE PICKED UP AND / OF WHICH WILL EXCLUDE BUS STOPS.	R SET DOWN ONLY AT DESIGNA	TED TAXI RANKS OR TAXI
		OR RANKING ON PRIVATE PROPER ION OF THE LANDLORD, A COPY OF		
	ROUTE, A	UT HAVING ENTERED INTO AN AGR AS CONTEMPLATED IN SECTION 88(OWN OF PASSENGERS ON SUCH RO ENT MUST BE SUPPLIED TO THE BO	2)(B) OF ACT 22 OF 2000, THE PI DUTE IS NOT PERMITTED, A COF	CKING UP AND SETTING
	ACCOMM HOLD ELS 5. RANK F RESPEC	IKS, WHETHER ON STREET OR OFF IODATED IN THE DEMARCATED ARE SEWHERE AT DESIGNATED HOLDIN PERMITS OR LETTERS OF AUTHORI CT OF ALL RANKS IN MUNICIPALITY TOWN AND CITIES.	A MAY OCCUPY THE RANK, EXC G AREAS TY MUST BE PRODUCED IN	
	6. THE AL TO THE GOOD F TRANSI CONFLI	LOCATION OF ANY ROUTE OR POR CONDITION THAT IT HAS BEEN APP FAITH AND THAT SUCH ROUTE WILL PIRE THAT THE ROUTE PORTION TH CT DUE TO IT HAVING BEEN APPRO	PROVED AND ALLOCATED IN . BE INVALID SHOULD IT IEREOF WILL, OR HAS CAUSED OVED BASED ON INCORRECT OF	
	ERROR RETURI 7. THE VE	INFORMATION SUPPLIED TO THE BO . IN SUCH INSTANCE THE OPERATION NED TO THE BOARD FOR CORRECT EHICLE MUST BE COVERED BY MOT S PERSONAL LIABILITY INSURANCE	NG LICENSE MUST BE ION. OR VEHICLE INSURANCE AS	

		transport Department: Transport Province of KwaZulu-Natal		GAZETTE LGKZNG19-2017- AUG REGION: ALL
1)	Application I	Number: APP0091505	2)	Gazette Number: LGKZNG19-2017-AUG
3)	ID NO. 42031	E MAZIBUKO 55515089 NOT AVAILABLE	4)	Applicant Address: P.O BOX 1209 NEWCASTLE 2940
5)		ence Holder: NOT APPLICABLE APPLICABLE	6)	Existing Licence Holder Address: NOT APPLICABLE
7)	Type of appl	ication: NEW OPERATING LICENCE	8)	Operating Licence Number: NOTAVAILABLE
9)	Vehicle Type	: METERED TAXI	10)	1 X 0-8 (SEATED) + 0 (STANDING)
11)	Region: AMA	JUBA		
12.1	12.1 depart from a2289 osizweni to arranged pick up point within a 50 kilometer radius and return			

		transport Department: Transport Province of KwaZulu-Natal			GAZETTE LGKZNG19-2017- AUG REGION: ALL
1)	Application N	umber: APP0091511	2)	Gazette Number: LG	KZNG19-2017-AUG
3)	Applicant: SM ID NO. 770223 Association: I ASSOCIATION	30800082 KWANDENGEZI TAXI OWNERS	4)	Applicant Address: 136 YASMIND RD MARIANNHILL KWA ZULU NATAL 3610	
5)	Existing Licer ID NO. 760719	n ce Holder: KHWELA GT 95421081	6)	Existing Licence Hol PO BOX35295 ZWELIBOMVU 3614	der Address:
7)	Type of applie	cation: NORMAL TRANSFER	8)	Operating Licence N LGKZN1503000586	umber:
9)	Vehicle Type:	MINIBUS	10)	1 X 12 (SEATED) + 0	(STANDING)
11)	Region: DUR	BAN WEST			
12.1	(MR518 WI ROAD, INT RIGHT INT RANK ANE KWANDEN RIGHT INT	ANDENGEZI TAXI RANK IN TOM-TOM RO HICH BECOMES MR468), TURN LEFT IN O WESTMEAD AND BACK INTO RICHMO O ANDERSON STREET TAXI RANK IN P D RETURN USING THE SAME ROUTE. IGEZI TO NEW GERMANY AND RETURN O AND ALONG OLD RICHMOND ROAD,	TO THE I OND ROA INETOW	M1, PROCEED INTO A AD, INTO AND ALONG N, AND RETURN TO K KWANDENGEZI TAXI EFT INTO THE M1, PR	ND ALONG RICHMOND OLD MAIN ROAD, TURN WANDENGEZI TAXI RANK IN TOM-TOM ROAD, DCEED INTO AND ALONG
	ROAD (M3 CROMPTC	D ROAD, INTO AND ALONG OLD MAIN R 2), INTO ESTON ROAD AND PROCEED 1 N STREET, LAUTH ROAD, GLENUGIE R O KWANDENGEZI TAXI RANK USING TH	FO ANDE OAD, OL	RSON STREET TAXI D MAIN ROAD INTO A	RANK ALONG
12.2	THE M1 W GRIMSBY INTO ALIC RETURN T DIRECTIO 2.2 FROM	ANDENGEZI TAXI RANK IN TOM-TOM R(HICH BEBOMCES HIGGINSON HIGHWA' ROAD, INTO SOUTH COAST ROAD, INT(E STREET, LEFT INTO LEOPOLD STREE O KWANDE-NGEZI TAXI RANK GENERA N. KWANDENGEZI TAXI RANK IN TOM-TOM 518 WHICH BECOMES MR468), TURN LI	y in An I D M7, in Et and F LLY ALC M ROAD,	EASTERLY DIRECTION TO UMBILO ROAD, IN PROCEED TO CANNON ONG THE SAME ROOU RIGHT INTO AND AL	N AND PROCEED INTO TO WARWICK AVENUE, NGATE TAXI RANK, AND ITE IN THE OPPOSITE ONG OLD RICHMOND
	ROAD TO FREEWAY QUEEN ST PROCEED	1518 WHICH BECOMES MR468), TURN LI THE ON-RAMP TO THE N3, TURN RIGHT (EAST) INTO OLD DUTCH ROAD, INTO / REET, INTO PINE STREET, INTO RUSSE TO CANNONGATE TAXI RANK, AND RE IE SAME ROUTE IN THE OPPOSITE DIRI	FONTO T ALICE ST EL STRE TURN T(THE N3 AND PROCEE TREET, INTO SOLDIEF ET, LEFT INTO LEOPO O KWANDE-NGEZI TA	D ALONG THE WESTERN RS' WAY, RIGHT INTO DLD STREET AND

		transport Department: Transport Province of KwaZulu-Natal		GAZETTE LGKZNG19-2017- AUG REGION: ALL
1)	Application	Number: APP0091516	2)	Gazette Number: LGKZNG19-2017-AUG
3)	VUMISA-NO ID NO. 2016	1: INANDA-CROSSROADS TAXI	4)	Applicant Address: 3 YORKPALM CLOSE PALMVIEW, PHOENIX KWA ZULU NATAL 4068
5)	Existing Lid ID NO. 7208	cence Holder: TB DLAMINI 3125686081	6)	Existing Licence Holder Address: 123 LINNET ROAD WOODHAVEN PARK MONTCLAIR KWAZULU NATAL 4006
7)	Type of app	Dication: NORMAL TRANSFER	8)	Operating Licence Number: LGKZN1403001274
9)	Vehicle Typ	e: MINIBUS	10)	1 X 14 (SEATED) + 0 (STANDING)
11)	Region: GR	EATER NORTH		
12.1	ROAD,LI	MTSHEBHENI TAXI RANK ALONG M25 TUR EFT TO RAILWAY ROAD TO BRIDGE CITY C Y ROAD RIGHT TO DLMENY ROAD TAKE LE	FF-LO	ADAND PICK UP PASSENGERS BACK TO
12.2	EMTSHE	EBHENI PICK UP POINTS.		
	PICK UP	POINT ONE.		
	PROCEE	MTSHEBHENI TAXI RANK ON M25 PROCEE ED TO NAMIBIA FROM NAMIBIA BACK TO BI CK EMTSHEBHENI TAXI RANK.		P138 LEFT TO KING BHEKUZULU ROAD, ZULU ROAD, JOIN P138, TURN RIGHT TO M25
	PICK UP	POINT TWO.		
	EMEPHI			P138, LEFT TO DALMENY MAIN ROAD UNTIL Y MAIN ROAD TURN RIGHT TO P138 JOIN M25
	PICK UP	POINT THREE.		
		MTSHEBHENI TAXI RANK ON M25, STRAIG ILWENI ROAD AT GWALA'S HOUSE BACK T		P138 TURNING AT THE INTERSECTION P138 3 JOIN M25 BACK TO EMTSHEBHENI TAXI

	transport Department: Transport Province of KwaZulu-Natal	GAZETTE LGKZNG19-2017- AUG REGION: ALL
AMATIKW	/E PICK UP POINTS	
OLD POS	T OFFICE UNTIL GOGO VUMA STORE, RIGHT TO	
PICK UP I	POINT TWO.	
PICK UP I	POINT THREE.	
NYONITH	WELENYE AND RETURN TO UNNAMED ROAD B	
PICK UP I	POINT FOUR.	
MBONAM	BI GENERAL DEALER UNTIL SS STORE AND RE	ETURN BACK TO UNNAMED ROAD PASS
PICK UP I	POINT FIVE.	
PICK UP I	POINT SIX.	
BETWEEN	N SS STORE & NGOQOKAZI, RETURN BACK FRC	
	FROM EM OLD POS EMTSHEF PICK UP I FROM EM UNNAME PICK UP I FROM EM MBONAM MBONAM PICK UP I FROM EM AND RET PICK UP I FROM EM AND RET PICK UP I	Transport

	transport Department: Transport Province of KwaZulu-Natal		GAZETTE LGKZNG19-2017- AUG REGION: ALL
1)	Application Number: APP0091519	2)	Gazette Number: LGKZNG19-2017-AUG
3)	Applicant: NE THUSI ID NO. 5009200508089 Association: NHLALAKAHLE TAXI ASSOCIATION	4)	Applicant Address: P.O. BOX 1574 GREYTOWN KWAZULU-NATAL
			3250
5)	Existing Licence Holder: NOT APPLICABLE ID NO. NOT APPLICABLE	6)	Existing Licence Holder Address: NOT APPLICABLE
7)	Type of application: NEW OPERATING LICENCE	8)	Operating Licence Number: NOTAVAILABLE
9)	Vehicle Type: MINIBUS	10)	1 X 15 (SEATED) + 0 (STANDING)
11)	Region: UMZINYATHI		
12.1	I FROM APPROVED TAXI RANK, PASS BUHLEBUYEZ ROAD, INTO KOMBA ROAD, INTO JABULA, INTO Z ROAD, INTO SOKHABASE ROAD, MTHEMBU ROAD INTO ZONDI ROAD, INTO INDUNA AVENUE, INTO F ROAD, INTO DR.GORDIN, INTO DR.ELLIOT ROAD, STREET, INTO PINE STREET, INTO DURBANSTRE STREET, INTO YORK STREET, COOPER STREET, INTO ERSKINE STREET, INTO MC CULLUM STREE INTO SLATTER STREET, INTO KELLY STREET, INT RANK.OFFLOAD, LOAD AND RETURN ALONG FOR	IG-ZAG I D, INTO (FRANCE INTO LC ET, INTO INTO SA ET, INTO FO BELL	ROAD, INTO GWANA ROAD, INTO NGWENYA COCHRAINE ROAD, INTO MAKHWACA ROAD, ROAD, INTO ANGOLA ROAD, INTO HOSPITAL DUIS BOTHA AVENUE, INTO BROWNING O VOORTREKKER STREET, INTO CATHCART ARGEANT STREET, INTO SHEPSTONE STREET, HARDING STREET, INTO SCOTT STREET, STREET, INTO GREYTOWN APPROVED TAXI

		transport Department: Transport Province of KwaZulu-Natal			GAZETTE LGKZNG19-2017- AUG REGION: ALL
1)	Application I	umber: APP0091526	2)	Gazette Number: LG	KZNG19-2017-AUG
3)	ID NO. 68082	P BUTHELEZI 85693081 VRYHEID TAXI ASSOCIATION	4)	Applicant Address: P.O BOX 1237 VRYHEID 3100	
5)	Existing Lice ID NO. 37101	nce Holder: JN BUTHELEZI 40173080	6)	Existing Licence Hol P.O BOX 221 VRYHEID KWAZULU-NATAL 3100	lder Address:
7)	Type of appli	cation: DECEASED TRANSFER	8)	Operating Licence N LGKZN0803000954	umber:
1	Vehicle Type Region: ZUL		10)	1 X 15 (SEATED) + 0	(STANDING)
12.1	FROM VR VRYHEID	YHEID PLAZA TAXI RANK TO MSAHWENI INTO STRETCH CRESCENT ROAD, TURN NTINUE AND PASS MNYATHI POST OFFIC	I LEFT I	NTO R69, CONTINUE	AND TURN RIGHT INTO
12.2	RIGHT IN	YHEID PLAZA TO SKOLBERG FROM VRY TO EMMET STREET, JOIN R33, CONTINU RG TAXI RANK AND RETURN.			
12.3	RIGHT IN STREET, O SAME RO	EKUZULU TAXI RANK TO VRYHEID PLAZ TO STRETCH CRESCENT , CONTINUE WI CONTINUE WITH SAME ROAD AND TURN AD AND TURN LEFT INTO SOUTH STREE TO STRETCH CRESCENT AND TURN LEF	ITH THE LEFT IN ET, CON	SAME ROAD AND JO TO WEST STREET, C TINUE WITH THE SAM	IN CHURCH ONTINUE WITH THE IE ROAD AND TURN
12.4	FROM VR JOIN P34/ AND RET CONDITIC	N: JP OR SETTING DOWN OF PASSENGERS	D TURN	LEFT INTO D349 TO Z	ZUNGWINI TAXI RANK
12.5	CONTINU	YHEID PLAZA TO DANNY DALTON FROM E WITH THE SAME ROAD, JOIN R34, CON JRN ALONG THE SAME ROUTE.			
12.6	R69 CON	TO SKHWEBEZI FROM VRYHEID PLAZA TINUE WITH THE SAME ROAD THEN TUR EZI TAXI RANK DIRECT AND RETURN.			
12.7	AND TUR AGAIN IN PASSING TURN LEF	ILWAY STATION, TURN RIGHT INTO STR N RIGHT INTO N11 INTO LAINGSNEK STF TO PIENAAR STREET, IN VOLKRUST, THE GREYLINGSTAD THEN RIGHT TO R51 PA TT TO M2 WEST,TURN INTO RISSIK STRE TAXI RANK IN JOHANNESBURG, AND RET	REET, LE EN CON ASSING EET, INT	eft into joubert s Tinue with R23 PAS Balfour to Join N3 O de Villiers, into	TREET, THÉN RIGHT T STANDERTON, 3 PASSING HEIDELBERG WANDERERS
12.8	WITH SAN JOIN N11	YHEID PLAZA TAXI RANK INTO CHURCH /IE ROAD PASS DUNDEE JOIN R602 PASS AND CONTINUE WITH THE SAME ROAD USING THE SAME ROUTE	S GLEN	COE, CONTINUE WITH	THE SAME ROAD AND
12.9	WITH THE	YHEID PLAZA TAXI RANK INTO STRETCH E SAME ROAD, TURN RIGHT INTO R618, F , PROCEED ALONG R66 INTO NONGOMA	PASS NO	GOME POLICE STATIC	ON THEN TURN RIGHT
12.1	LEFT INT	AZA TAXI RANK INTO CHURCH STREET, O R66 AND CONTINUE WITH R66, THEN T A TAXI RANK AND RETURN USING THE S	URN RI	GHT INTO MAHLABAT	

1	<u>e</u> ra .	
	transport	GAZETTE
2	Department: Transport	LGKZNG19-2017- AUG
- Andreas	Province of KwaZulu-Natal	REGION: ALL
12.11	STREET INTO R34 AND CONTINUE WITH TH	EID INTO STRETCH CRESCENT, TURN LEFT INTO EAST E SAME ROAD, PASS MELMOTH TURN LEFT TO NKWALINI, IHT INTO EMPANGENI TAXI RANK AND RETURN. URNEY.
12.12	PASS MELMOTH JOINING R66, PASS ESHON PASS BALLITO THEN CONTINUE ALONG TH RIGHT INTO LEOPARD STREET THEN JOIN	O EAST STREET INTO R34 AND CONTINUE ALONG R34, VE, PASS GINGINDLOVU TILL JOIN N2 PROCEED ALONG N2, E COAST THEN TURN LEFT INTO UMGENI ROAD AND TURN BEREA ROAD, CONTINUE INTO NEW MARKET TURN INTO IGENI ROAD AGAIN INTO NEW DURBAN STATION TAXI RANK URNEY
12.13	FROM VRYHEID PLAZA TO PONGOLA.	
		RETCH CRESCENT, TURN LEFT INTO R69, CONTINUE ALONG 8 R69 THEN TURN LEFT INTO N2 AND PROCEED UNTIL URN.
	RETURN JOURNEY: SAME AS FORWARD.	
12.14	VRYHEID PLAZA TO PAULPIETTERSBURG.	
		RETCH CRESCENT ROAD, TURN LEFT INTO R69, TURN LEFT AD AND TURN RIGHT INTO PAULPIETTERSBURG TAXI
	RETURN.	
	R33, CONTINUE WITH THE SAME ROAD AND RETURN.	URCH STREET, TURN RIGHT INTO EMMET STREET, JOIN D TURN RIGHT INTO PAULPIETTERSBURG TAXI RANK AND
12.15	RETURN JOURNEY: SAME AS FORWARD JO VRYHEID PLAZA TAXI RANK TO DUNDEE.	URNEY.
12.15	FROM VRYHEID PLAZA TAXI RANK, TURN R	IGHT INTO CHURCH STREET, CONTINUE ALONG CHURCH ID ALONG R33, TURN RIGHT INTO DUNDEE TAXI RANK AND
	RETURN JOURNEY: SAME AS FORWARD JC	URNEY.
12.16	VRYHEID PLAZA TO HLOBANE.	
	FROM VRYHEID PLAZA TAXI RANK INTO ST RIGHT INTO P49 AND PROCEED TO HLOBAI	RETCH CRESCENT ROAD, TURN LEFT INTO R69 AND TURN NE TAXI RANK.
12.17	VRYHEID PLAZA TAXI RANK TO NQUTHU.	
		TREET AND JOIN R34,CONTINUE WITH THE SAME ROAD ,CONTINUE WITH THE SAME ROAD AND TURN LEFT INTO
	RETURN JOURNEY: SAME AS FORWARD JC	URNEY.
	JOIN R34 CONTINUE WITH THE SAME ROAD	URCH STREET THEN TURN LEFT INTO EAST STREET AND AND TURN RIGHT INTO P463 CONTINUE WITH THE SAME S MONDLO AND TURN LEFT INTO P54 CONTINUE WITH THE J TAXI RANK.
	RETURN JOURNEY SAME AS FORWARD JO	JRNEY.

	transport Department: Transport Province of KwaZulu-Natal	GAZETTE LGKZNG19-2017- AUG REGION: ALL
12.18	VRYHEID PLAZA RANK TO NKANDLA.	
	FROM VRYHEID PLAZA TAXI RANK INTO CHURCH STREET, AND JOIN F ROAD AND TURN LEFT INTO P54 AT BLOODRIVER, CONTINUE WITH TH CONTINUE WITH THE SAME ROAD AND TURN RIGHT INTO FORT LUWI ROAD UNTIL NKANDLA TAXI RANK. RETURN JOURNEY: SAME AS FORWARD JOURNEY.	HE SAME ROAD PASS NOUTHU
12.19	VRYHEID PLAZA TAXI RANK TO NEWCASTLE.	
	FROM VRYHEID TAXI RANK INTO CHURCH STREET,INTO R33 TURN RI UTRCHT, THEN TURN LEFT INTO R23 THEN TURN RIGHT AND JOINING NEWCASTLE TAXI RANK AND RETURN.	
	RETURN JOURNEY: SAME AS FORWARD JOURNEY.	

			transport Department: Transport Province of KwaZulu-Natal		GAZETTE LGKZNG19-2017- AUG REGION: ALL
ſ	1)	Application I	Number: APP0088515	2)	Gazette Number: LGKZNG19-2017-AUG
	3)	Applicant: M ID NO. 67010 Association:		4)	Applicant Address: C 715 INANDA NEWTOWN INANDA DURBAN KWA-ZULU NATAL 4310
	5)	Existing Lice ID NO. 45050	ence Holder: KJ MFEKA 065493086	6)	Existing Licence Holder Address: 70 CASTLEHILL NEWLANDS WEST KWAZULU NATAL KWA-ZULU NATAL 4037
	7)	Type of appli TRANSFER	ication: RENEWAL AND NORMAL	8)	Operating Licence Number: LKNKZN0117259
	9)	Vehicle Type	: NOT AVAILABLE	10)	1 X 15 (SEATED) + 0 (STANDING)
	11)	Region: GRE	ATER NORTH		
	12.1	a) From a Woodpeck into Leopo	ker Road to Road M27, M24 off ramp south alo old Street, right into Alice Street, right into Grey	ong M4 / Stree	
	 b) From approved taxi rank Mdeni Road, Crocodile Road to Road 20250, Lovisa Road, Road 20214, Stifand Road, Road 20114, Lilly Road 20113; Lemon Road 2028, Crocodile Road, Plum Street 20108, on M27 to Maramp South along M4 to - First Alternative Umhlanga Rocks off-ramp, left Umhlanga Rocks Drive, becoming Lighthouse Road, Tannager Way, Lagoon 		codile Road, Plum Street 20108, on M27 to M4 off –		
		Second Al M4 off-ran Armstrong Ordinance Prince Alfr Return Ro From Princ	np to La Lucia Mall, left into Link Road, left Arr Avenue, right Link Road, right Rodge Road to Road, into Leopold Street, right into Warwick red Street Taxi Rank oute:	to Old	g Avenue, and turn around at the Taxi Rank on on-ramp along M4 into Stanger Street, right ue, right Alice Street, right Grey Street, left into Fort Road, left into Stanger Street into M4 and

		transport Department: Transport Province of KwaZulu-Natal			GAZETTE LGKZNG19-2017- AUG REGION: ALL
1)	Application M	Number: APP0091065	2)	Gazette Number: LG	KZNG19-2017-AUG
3)	Applicant: NI ID NO. 77041 Association:		4)	Applicant Address: P.O BOX 2238 EZAKHENI LADYSMITH 3381	
5)	Existing Lice ID NO. 62061	ence Holder: SM MBELE 55863084	6)	Existing Licence Hol PO BOX 7041 EZAKHENI KWAZULU NATAL KWA-ZULU NATAL 3370	lder Address:
7)	OPERATING		8)	Operating Licence N	umber: LKNKZN0121969
9)	Vehicle Type	: MINIBUS TAXI	10)	1 X 9-16 (SEATED) +	0 (STANDING)
11)	Region: UTH	UKELA			
12.1	Inbound: From Lyell N11, along Pretorius S Outbound: From Wee right into F into Lyell S	MITH TO WEENEN SMITH TO WEENEN Street Taxi Rank, turn left into Queen Street, y N11, into R103, proceed along R103, turn left Street, turn left into Retirf Street, turn left into V enen Taxi Rank in Valley Street, turn left into B R74, proceed and turn right into R103, proceed Street Taxi Rank in Ladysmith.	ft into F /alley \$ oshoff	R74, proceed along R74 Street Taxi Rank in Wee Street, turn left into An	a, turn left into Andries enen dries Pretorious Street, turn
	Inbound: From Lyell N11, into F into East S Boshoff St Pine Stree Outbound: From Pine turn left int	I Street Taxi Rank, turn left into Queen Street, R103, proceed along R103, turn left into N3, pr Street, turn left into Boom Street, left into Retie reet, turn right into Church Street, turn right int ta Taxi Rank Street Taxi Rank, turn left into Church Street, to Boshoff Street, into the circle, proceed along to Colenso, off join R103, proceed along N11,	roceed f Stree to Otto turn le g, turn	along N3, turn right int t, turn right into Pieterm Lane, turn left into Piet eft into West Street, turr left into N3 Freeway, pi	o Church Street, turn right naritz Street, turn left into termaritz Street, turn left into n right into Victoria Street, roceed along N3 Freeway,
12.3	Inbound: From Lyell from Lyell King Stree Road R10 Outbound: From Harr	ismith Taxi Rank in Marchechnia Street corner long Harrismith Road R103, into Port Road, int	urn lef procee Street r, Garv	t into Lyell Street, turn r d along Harrismith Roa ode Street, into Harrisn	right into King Street, along ad R103 into Harrismith nith Street Road R103,

		transport Department: Transport Province of KwaZulu-Natal	GAZETTE LGKZNG19-2017- AUG REGION: ALL
2.4	15.LADYS	SMITH TO QWAQWA	
	into Harris	smith R103, along Harrismith R103 Road, into R proceed along Mamloot Street into Phuthaditsha	urn left into Deate Street, into Harrismith Road, turn left 527 proceed R527, turn left into Momloot Street aba Corner Mamdoi Street and Motebang Street Taxi
	turn right	proved Taxi Rank in Phuthaditshaba, corner Man into R527 Road, proceed along R527 Road, into along Harrismith R103, into Port Road, into King	ndoi Street and Motegang Street, into Mampoi Street, Marckechnia Street, into Harrismith Road R103, Street, turn left into Lyell Street, turn right into Lyell
2.5	16.LADYS	SMITH TO BERGVILLE	
	into R616		ng Lyell Street, turn left into N11, along N11, turn right t into Kingsway Street, turn right into South Street, turn oved Taxi Rank in Bergville
	turn left in	proved Taxi Rank in Bergville, into High Street, tu	urn right into Shawatt Street, turn right into South Street, it into R616, proceed along R616, turn left into R103, eet Taxi Rank
2.6	17. LADY	SMITH TO WINTERTON	
	along N11		rn left into Lyell Street, turn left into N11 and proceed left into Winterton Road R616 proceed and turn left into
			R600 proceed along R600 turn right into R616 turn left urn into Lyell Street until the Taxi Rank.
2.7	18. LADY	SMITH TO GREYTOWN	
	N11 and i	II Street Taxi Rank turn left into Queen Street, tu nto R103 and turn left into R74 into Muden Roa < in Greytown.	irn into Lyell Street, turn left int N11 and proceed along ad and turn right into Bell Street, turn into Umhlangeini
	and turn i	hlangeni Taxi Rank turn right into Bell Street, tur	n left into Muden Road and proceed along Muden Road 3 and turn left into N11 and proceed along N11, turn into

		transport Department: Transport Province of KwaZulu-Natal	GAZETTE LGKZNG19-2017- AUG REGION: ALL
12.8	19.LADYS	MITH TO NEWCASTLE	
	Crawshaw	Street Taxi Rank turn left into Queen Street, turn in Road turn into Newcastle Road into N11 and proce et and turn into Kirkland Street turn right into Newca	eed along Newcastle Road N11 and turn left into
	right into N Thompsor	castle Taxi Rank in Terminus Street and turn left int lewcastle Road N11. Proceed along Newcastle Roa Road into Illing Road and drop and turn right into A t Taxi Rank.	ad N11 turn right into Thompson Road along
12.9	20.LADYS	MITH TO DUNDEE	
	Newcastle Road turn	Street Taxi Rank turn left into Queen Street, turn in Road N11 proceed along Newcastle Road N11 and right into R614 and turn right into R68 Karilandmar etand proceed along Smith Street and turn left into	d turn right into R602 Road Elandslaagte along R602 n Street, turn left into Victoria Street, turn left into
	Street R68 Turn left in Thompson	dee Taxi Rank turn right into Smith Street, turn into 8 turn right into Karilandman Street R68 turn left into to Newcastle Road N11 ad proceed along Newcast	Smith Street, right into Victoria Street R68. Victoria R614 and proceed along R614 turn left into R602. Road N11 turn left into Thompson Road. From ht into Alfred Street proceed along Alfred Street and
12.10	21.LADYS	MITH TO DURBAN	
	proceed al Crompton	Street Taxi Rank turn left into Queen Street, turn ir ong R103 turn left into N3 and proceed along and t Road and drop off along Crompton Road back into at turn left into Umngeni Road and proceed and turn	urn left into Pinetown old main Road, turn into N3 proceed along N3 into Old Dutch Road turn into
		orne Street Taxi Rank turn left into First Avenue and eopold Street, join N3 and proceed along N3 and tu	

AUDIALITY SURF

transport

Department: Transport Province of KwaZulu-Natal



12.11 CONDITIONS/RESTRICTIONS

1. Passengers may be picked up and/or set down only at designated Taxi Rank or Taxi Stop, which shall exclude Bus Stops.

2. On the inbound trip to Durban, Newcastle, Dundee, Colenso, Greytown no passengers may be picked up enroute from leaving the magisterial of Klipriver until reaching the destination rank.

3. On the return trip to KKlipriver, no passengers may be set down until reaching the Magisterial District of Klipriver.

4. Entry or ranking on private property is not permitted without permission of the Landlord, a copy of which must be supplied to the Board before issue operating licence.

5. Without having entered into an agreement with other operators on a common route, as contemplated by section 88 (2) (B) of Act 22 of 2000, the picking up or setting down of passengers on such route is not permitted. A copy of such agreement must be supplied to the Board.

6. At ranks, whether on -street or off-street, only the taxis that can be accommodated in the demarcated area may occupy the rank, excess vehicles must hold elsewhere at designated holding areas.

7. Rank permits or letters of authority must be produced in respect of all ranks in municipal arrears, in particular major towns and cities.

8. The allocation of any route or portion of a route is subject to the condition that it has been approved and allocated in good faith and that such route will be invalid should it transpire that the route or portion thereof will, or has caused conflict due to it having been approved based on incorrect or false information supplied to the Board or as a result of an error. In such instance the operating licence must be returned to the Board for correction.

9. The vehicle must be covered by motor vehicle insurance as well as personal liability insurance.

12.12 12.LADYSMITH TO ESTCOURT

Inbound:

From Lyell Street Taxi Rank, turn left into Queen Street, turn left into Lyell Street, turn left into R103, proceed R103 into Harding Street, turn left into Estcourt Taxi Rank.

Outbound:

From Estcourt Taxi Rank, turn left into Alexandra Street, turn left into Harding Street, into R103, proceed along R103, turn left into N11, into Lyell Street, along Lyell Street, and turn right into Lyell Street Taxi Rank

		transport Department: Transport Province of KwaZulu-Natal		GAZETTE LGKZNG19-2017- AUG REGION: ALL
1)	Application N	lumber: APP0091330	2)	Gazette Number: LGKZNG19-2017-AUG
3)	Applicant: Th ID NO. 54111 Association:		4)	Applicant Address: PO BOX 204 KRANSKOP KZN KWA-ZULU NATAL 3268
5)	Existing Lice ID NO. NOT A	nce Holder: NOT APPLICABLE APPLICABLE	6)	Existing Licence Holder Address: NOT APPLICABLE
7)	Type of appli	cation: NEW OPERATING LICENCE	8)	Operating Licence Number: LGKZN0203000219
9)	Vehicle Type	: MINIBUS TAXI	10)	1 X 9-16 (SEATED) + 0 (STANDING)
11)	Region: UMZ	INYATHI		
12.1	FROM KR LEFT R74 ROAD AN	PASS MAPHUMALO STRAIGHT TO ST	EET AND TU	JRN TO MAIN ROAD, FROM MAIN ROAD TURN STANGER R74 TURN RIGHT KINGSHAKA HT TO BALCOMB STREET AND RIGHT TO
12.2	FROM AL STANGEF M17 FROM TURN RIG	WYN TURN RIGHT TO MAIN ROAD, AN 8 JOIN N2 STRAIGHT TO DURBAN FRO 11 M4 TO UMNGENI ROAD AND TURN	ND THEN TU OM N2 TURI RIGHT TO L BEREA ANI	Y TAXI RANK TURN RIGHT TO ALWYN STREET, JRN LEFT TO R74 DOWN TO STANGER. FROM N LEFT TO M41 AND TURN LEFT TO M4, JOIN LEOPOLD ROAD FROM THERE TO M13 BEREA, D THEN JOIN M4 NORTH COAST ALICE
12.3	TURN RIG TURN LEF STRAIGH TOP RAN MAXWELI	GHT TO MAN ROAD AND THEN TURN I FT TO R102, FROM P110 STRAIGHT TO T TO EMPANGENI, AT EMPANGENI RA K, FROM EMPAMGENI RAIL TAXI RAN	LEFT TO P7 D GINGINDI AIL TAXI RA K TURN RIC	RANSKOP TAXI RANK TO ALWYN STREET 4, FROM P74 TURN LEFT AT KWAJIM TO P110, OVU AND LEFT R66 TO RIGHT R102 AGAIN NK OFF LOAD AND CONTINUE TO EMPANGENI GHT TO TANNER ROAD TO MAIN ROAD TO REET AND TURN RIGHT TO EMPANGENI TOP
12.4	STREET 1 STREET 1	URN RIGHT MAIN ROAD AND TURN F	RIGHT R74	K TURN RIGHT ALWYN STREET, FROM ALWYN STRAIGHT TO GREYTOWN FROM DURBAN T SARGEANT STREET TO GREYTOWN TAXI
12.5	STREET A R33 TO LE DROP NE	ND JOIN MAIN ROAD, FROM MAIN RO EFT MISPAH R33 DELIVER PASSENGE	DAD TURN ERS TO PIE ERMARITZI	KRANSKOP TAXI RANK TURN RIGHT ALWYN RIGHT R74 AND THEN TURN LEFT AHERNS TERMARITZBURG ON R33 ROAD, PICK AND BURGIN CHURCH STREET AND DELIVER THE N AND RETURN.

	transport Department: Transport Province of KwaZulu-Natal		GAZETTE LGKZNG19-2017- AUG REGION: ALL
1)	Application Number: APP0091379	2)	Gazette Number: LGKZNG19-2017-AUG
3)	Applicant: SE SHABALALA ID NO. 7005265386088 Association: MKHONDENI TAXI OWNERS ASSOCIATION	4)	Applicant Address: P O BOX 717 PMBURG KWA ZULU NATAL 3201
5)	Existing Licence Holder: NOT APPLICABLE ID NO. NOT APPLICABLE	6)	Existing Licence Holder Address: NOT APPLICABLE
7)	Type of application: NEW OPERATING LICENCE	8)	Operating Licence Number: LGKZN0403000411
9)	Vehicle Type: MINIBUS	10)	1 X 15 (SEATED) + 0 (STANDING)
11)	Region: UMGUNGUNDLOVU		
12.1	I CHARTER SERVICE FROM APPROVED TAXI RA OF KWAZULU-NATAL ONLY. NO PICKING UP O		
12.2	INBOUND LINCOLN MEADE - FREEDOM SQUAF MEADE TERMINUS AT CORNER GRIMTHORP A MCPHRSON ROAD INTO DUNSBY ROAD INTO O HESKETH DRIVE LEFT INTO NEW ENGLAND RO STREET INTO LONGMARKET STREET LEFT INT INTO OLD MARKET ROAD TO MARKET ROAD T FREEDOM SQUARE TERMINUS RIGHT INTO LO AND FOLLOW SAME ROUTE AS INBOUND ROU	ND STAMF GRIMTHOR DAD RIGHT TO RETIEF O FREEDO NGMARKE	ORD ROADS ALONG STAMFORD ROAD INTO PE ROAD LEFT INTO MURRAY ROAD INTO INTO SURREY ROAD, INTO BOSCHOFF STREET LEFT INTO CHURCH STREET LEFT M SQUARE TERMINUS. OUTBOUND: FROM T STREET, LEFT INTO BOSCHOFF STREET
12.3	BROWN ROADS INTO SHORTS RETREATS ROA ROAD RIGHT INTO MARKET ROAD INTO N3 LEF RIGHTINTO LONGMARKET STREET, LEFT INTO INTO OLD MARKET STREET TO FREEDOM SQU ALTERNATIVE INBOUND: SAME AS ABOVE TO I	AD LEFT IN T INTO DU RETEIF S JARE TERM N3, TO CHU OLD MARK NUS INTO /	TO PORTLAND ROAD, LEFT INTO CB DOWNS IRBAN ROAD, INTO COMMERCIAL ROAD, IREET, LEFT INTO CHURCH STREET, LEFT IINUS. JRCH STREET GREYTOWN ROAD OFF ET STREET TO FREEDOM SQUARE TERMINUS. ARCHBELL STREET, LEFT INTOLOOP STREET,
	INTO HESKETH DRIVE, RIGHT INTO FOXON RO ROAD, LEFT INTO CB DOWNES ROAD, RIGHT II ROAD TO MKHONDENI TERMINUS AT CORNER	AD, LEFT I NTO PORT SHORTS F	NTO VARLEY ROAD, RIGHT INTO MURRAY LAND ROAD, RIGHT INTO SHORTS RETREATS RETREAT AND LESTER BROWN ROADS.
12.4	INTO MARKET STREET LEFT INTO N3 DURBAN LONGMARKET STREET, LEFT INTO RETIEF STR MARKET STREET TO TERMINUS AT FREEDOM	ROAD INT REET LEFT SQUARE. ERMINUS O COMMEF	O COMMERCIAL ROAD LEFT INTO INTO CHURCH STREET LEFT INTO OLD AT FREEDOM SQUARE INTO ARCHBELL RCIAL ROAD, INTO DURBAN ROAD, INTO N3,

		transport Department: Transport Province of KwaZulu-Natal		GAZETTE LGKZNG19-2017- AUG REGION: ALL
1)	Application N	Number: APP0091409	2)	Gazette Number: LGKZNG19-2017-AUG
3)	Applicant: K ID NO. 47021 Association:		4)	Applicant Address: PO BOX 793 ESTCOURT KWAZULU-NATAL 3310
5)	Existing Lice ID NO. NOT A	nce Holder: NOT APPLICABLE APPLICABLE	6)	Existing Licence Holder Address: NOT APPLICABLE
7)	Type of appli	cation: NEW OPERATING LICENCE	8)	Operating Licence Number: LGKZN0303000578
9)	Vehicle Type	: MINIBUS	10)	1 X 15 (SEATED) + 0 (STANDING)
11)	Region: UTH	UKELA		
12.1	FROM AP		S FRE	EORGE STREET, TURN RIGHT INTO R74 AND RE DIRECT TO ESTCOURT, ALONG LORNE ANDRA STREET TAXI RANK.

			transport Department: Transport Province of KwaZulu-Natal			GAZETTE LGKZNG19-2017- AUG REGION: ALL
1)	Ар	plication N	lumber: APP0091425	2)	Gazette Number: LG	KZNG19-2017-AUG
3)	ID As	NO. 35061	V SITHOLE 25265085 ZAMOKUHLE TAXI ASSSOCIATION (POR ⁻	4)	Applicant Address: P O BOX 1407 PORT SHEPSTONE 4240	
5)			nce Holder: NOT APPLICABLE APPLICABLE	6)	Existing Licence Hol NOT APPLICABLE	der Address:
7)	Ту	pe of appli	cation: NEW OPERATING LICENCE	8)	Operating Licence N	umber: LKNKZN0120019
9)	Ve	hicle Type	: MINIBUS TAXI	10)	1 X 9-16 (SEATED) +	0 (STANDING)
11)	Re	gion: UGU	-OGWINI			
12.1		1. PORT	SHEPSTONE TO DURBAN:			
		UMKOMA BROOK S PORT SHI RESTRIC	EPSTONE ALONG RYDER STREET JOININ AS, AMANZIMTOTI JOINING JOURNEY RC TREET 61, AND RETURN TO PORT SHEPS EPSTONE TAXI RANK RYDER STREET. FION: TO PORT SHEPSTONE - NO PICK ON THE	AD TO STONE	OFF LOAD ISIPHINGC OFFLOAD, UMTHWAL), REUNION, WEMA TO UME, HIBBERDENE TO
12.2		PORT SHI ROAD TO	SHEPSTONE TO UMZINTO EPSTONE TAXI RANK ALONG RYDER STF UMZINTO TAXI RANK, AND RETURN TO F ENE DIRECT TO PORT SHEPSTONE TAXI	PORTS		
12.3		PORT SHI OFFLOAD PORT SHI	SHEPSTONE TO MTATA EPSTONE TAXI RANK TO MANDELA DRIV MT AYLIFF, QUMBU, TSOLO, MT FREE T EPSTONE. OFFLOAD PADDOCK, MURCHI INE TAXI RANK	O UMT	ATA TO MADERIA STR	EET, AND RETURN TO
12.4		PORT SHI WINKELS	SHEPSTONE TO JOHANNESBURG: EPSTONE TAXI RANK TO RYDER STREET PRUIT TO UMBUMBULU TO PIETERMARIT ARROW ROAD ANDERSON STREET, TO V JRN.	ZBURG	G TO M2 WEST JOHAN	INESBURG, INTO AND

	Department: Transport Province of KwaZulu-Natal		GAZETTE LGKZNG19-2017- AUG REGION: ALL
1) Applicatio	n Number: APP0091432	2)	Gazette Number: LGKZNG19-2017-AUG
3) Applicant ID NO. 43	MA ZONDO 0285298088 on: PIESANG RIVER TRANSPORT SERVICES	4)	Applicant Address: 5035 MAGALELA PLACE LAMONTVILLE, DURBAN KWAZULU NATAL KWA-ZULU NATAL 4027
	icence Holder: NOT APPLICABLE T APPLICABLE	6)	Existing Licence Holder Address: NOT APPLICABLE
7) Type of a	plication: NEW OPERATING LICENCE	8)	Operating Licence Number: LKNKZN0145811
	pe: MINIBUS REATER NORTH	10)	1 X 12 (SEATED) + 0 (STANDING)
on-ram Lightho Avenue		e, Ligh dinanc /ard St	thouse Road, left Tannager Way, Lagoon Drive, e Road, becoming Leopold Street, right Warwick reet Taxi Rank and return, left Field Street, right Old
 2. WATERLOO TO DURBAN a) From an approved Rank in Crocodile Road, Bat Road, Woodpecker Road, Stifanot Road 20214, Python Road Woodpecker Road to Road M27, M24 off ramp south along M4, into Stanger Street, right into Ordinance Road, into Leopold Street, right into Alice Street, right into Grey Street, left into Prince Edward Street Taxi rank. b) From approved taxi rank Mdeni Road, Crocodile Road to Road 20250, Lovisa Road, Road 20214, Stifanot Road, Road 20114, Lilly Road 20113; Lemon Road 2028, Crocodile Road, Plum Street 20108, on M27 to M4 off ramp South along M4 to - First Alternative Umhlanga Rocks off-ramp, left Umhlanga Rocks Drive, becoming Lighthouse Road, Tannager Way, Lagoon Drive, Lighthouse Road M4 South. Second Alternative M4 off-ramp to La Lucia Mall, left into Link Road, left Armstrong Avenue, and turn around at the Taxi Rank on Armstrong Avenue, right Link Road, right Rodge Road to M4 on-ramp along M4 into Stanger Street, right Ordinance Road, into Leopold Street, right into Warwick Avenue, right Alice Street, right Grey Street, left into Prince Alfred Street Taxi Rank Return Route: From Prince Edward Street, left into Field Street, right into Old Fort Road, left into Stanger Street into M4 and proceed along the alternatives set out above in reverse. 			

		transport Department: Transport Province of KwaZulu-Natal		GAZETTE LGKZNG19-2017- AUG REGION: ALL
12.3	3. WATER	RLOO TO VERULAM		
			dile Road, Bat Road, Woodpecker Road 7 to the taxi rank in Ireland Street and r	
		Road, Plum Street 20108, on M2	d, Crocodile Road, to Road 20250, Roa 7 along M27 to the taxi rank in Ireland	
		of the routes as set out in paragr	aphs (a) and (b) along M27, to Lotus R i Rank and returnalong the same route.	
	Second Al Ireland Ta		Waterloo MPA Waybridge, M27 to Wa	terloo.
12.4	(a)From a Road, Wo	odpecker Road to M27 to M4 on	le Road, Bat Road, Woodpecker Road, ramp South to R79 Ottawa R102 to Ph ank and return along the same route.	
	Road 201	14, Lilly Road 20113, Lemon Roa	, Crocodile Road, to Road 2026, Lovisa ad 2028, Crocodile Road, Plum Street o oceed along Phoenix P1929 taxi rank a	on M27 to M4 on ramp South to
12.5	From Ran		t into Ithendele Drive into Nyala Road, nk and return along the same route.	left into Sibisi Road, right
12.6	From Ran Umngeni F		almeny Road, left Ntuzuma Access Roa /ay Taxi Rank, right into Field Street, le	
	right along	N2 to N2 off ramp with Inanda F	Dalmeny Road, left Ntuzuma Access Ro Road, left M21 Inanda Road through Sp pold Street Warwick Avenue to Centena	ringfield Park, right North Coast
	(NO PICK	ING UP OF PASSENGERS ALO	NG UMNGENI ROAD)	
	right N2 al	ong N2 to its off rampwith M21 a liers Way Taxi Rank, right into Fi	Dalmeny Road left Ntuzuma Access Roa nd Umngeni left M19, into Umngeni M1 eld Street, left into Leopold Street, Wan	9 Connaught Bridge, Umngeni
	(NO PICK	ING UP OF PASSENGERS ALO	NG UMNGENI ROAD).	

		transport Department: Transport Province of KwaZulu-Natal		GAZETTE LGKZNG19-2017- AUG REGION: ALL
1)	Application I	Number: APP0091433	2)	Gazette Number: LGKZNG19-2017-AUG
3)	Applicant: M ID NO. 43102 Association:		4)	Applicant Address: 5035 MAGALELA PLACE LAMONTVILLE, DURBAN KWAZULU NATAL KWA-ZULU NATAL 4027
5)	Existing Lice ID NO. NOT /	ence Holder: NOT APPLICABLE APPLICABLE	6)	Existing Licence Holder Address: NOT APPLICABLE
7)	Type of appl	ication: NEW OPERATING LICENCE	8)	Operating Licence Number: LKNKZN0123233
9) 11)	Vehicle Type		10)	1 X 15 (SEATED) + 0 (STANDING)
11) 12.1		ATER NORTH		
	on-ramp N Lighthous Avenue, ri	e Road on-ramp M4 South to Durban, right Ord	e, Ligh dinanc ard Sti	thouse Road, left Tannager Way, Lagoon Drive, e Road, becoming Leopold Street, right Warwick reet Taxi Rank and return, left Field Street, right Old
12.2	2. WATEF	RLOO TO DURBAN		
	Woodpeck into Leopo b) From a Road, Roa	ker Road to Road M27, M24 off ramp south alc old Street, right into Alice Street, right into Grey pproved taxi rank Mdeni Road, Crocodile Roac	ong M4 v Stree	odpecker Road, Stifanot Road 20214, Python Road, I, into Stanger Street, right into Ordinance Road, t, left into Prince Edward Street Taxi rank. ad 20250, Lovisa Road, Road 20214, Stifanot codile Road, Plum Street 20108, on M27 to M4 off –
		native I Rocks off-ramp, left Umhlanga Rocks Drive, b nthouse Road M4 South.	becom	ing Lighthouse Road, Tannager Way, Lagoon
	Armstrong Ordinance Prince Alfi Return Ro From Prin	np to La Lucia Mall, left into Link Road, left Arn y Avenue, right Link Road, right Rodge Road to e Road, into Leopold Street, right into Warwick red Street Taxi Rank oute:	M4 o Avenu	
		J		

		transport Department: Transport Province of KwaZulu-Natal	GAZETTE LGKZNG19-2017- AUG REGION: ALL
12.3	3. WATER	RLOO TO VERULAM	
		an approved Taxi Rank in Crocodile Road, Bat Road, Woodpecker Ro odpecker Road to M27 along M27 to the taxi rank in Ireland Street and	
		Approved taxi rank in Mdeni Road, Crocodile Road, to Road 20250, R Road, Plum Street 20108, on M27 along M27 to the taxi rank in Irelan e.	
		native of the routes as set out in paragraphs (a) and (b) along M27, to Lotus oss Street, into Ireland Street Taxi Rank and returnalong the same rout	
	Second Al Ireland Ta	Iternative ixi Rank proceed to South Ridge, Waterloo MPA Waybridge, M27 to W	/aterloo.
12.4	(a)From an Road, Wo	RLOO TO PHOENIX PLAZA n approved Taxi Rank in Crocodile Road, Bat Road, Woodpecker Roa odpecker Road to M27 to M4 on ramp South to R79 Ottawa R102 to F lighway to Phoenix Plaza Taxi Rank and return along the same route.	
	Road 201	pproved taxi rank in Mdeni Road, Crocodile Road, to Road 2026, Lovi 14, Lilly Road 20113, Lemon Road 2028, Crocodile Road, Plum Stree wa R102 to Phoenix Highway, proceed along Phoenix P1929 taxi rank	t on M27 to M4 on ramp South to
12.5	From Ran	NG TO KWAMASHU STATION k on Road 108466 (new road) left into Ithendele Drive into Nyala Road Road, right Malandela Road to Rank and return along the same route.	d, left into Sibisi Road, right
12.6	From Ran Umngeni I	NG TO DURBAN k Road 108466 (new road) left Dalmeny Road, left Ntuzuma Access R Road, Soldiers Way to Soldiers Way Taxi Rank, right into Field Street, / Road Rank.	
	right along	k Road 108466 (new road), left Dalmeny Road, left Ntuzuma Access F g N2 to N2 off ramp with Inanda Road, left M21 Inanda Road through S coming Umngeni Road, right Leopold Street Warwick Avenue to Cente	Springfield Park, right North Coast
	(NO PICK	ING UP OF PASSENGERS ALONG UMNGENI ROAD)	
	right N2 al	k Road 108466 (new road), left Dalmeny Road left Ntuzuma Access R long N2 to its off rampwith M21 and Umngeni left M19, into Umngeni M diers Way Taxi Rank, right into Field Street, left into Leopold Street, Wa K.	M19 Connaught Bridge, Umngeni
	(NO PICK	ING UP OF PASSENGERS ALONG UMNGENI ROAD).	

			transport Department: Transport Province of KwaZulu-Natal			GAZETTE LGKZNG19-2017- AUG REGION: ALL
1)	Ар	plication N	lumber: APP0091439	2)	Gazette Number: LG	KZNG19-2017-AUG
3)	ID As	plicant: BNND. 64011 Sociation: SOCIATIO	00550080 VULAMEHLO TAXI OWNERS	4)	Applicant Address: P.O BOX 629 SCOTTBURGH 4180	
5)		isting Lice NO. 64111	nce Holder: VI SHEZI 35760083	6)	Existing Licence Hol PO BOX 204 UMZINTO KWA-ZULU NATAL 4200	der Address:
7)		pe of appli PERATING	cation: DECEASED TRANSFER AND NEW LICENCE	8)	Operating Licence N	umber: LKNKZN0117367
9)	Ve	hicle Type	: MINIBUS TAXI	10)	1 X 9-16 (SEATED) +	0 (STANDING)
11)	Re	gion: UGU	-OGWINI			
12.1		ROUTE : 2 DUDUDU	2 TO DURBAN			
		along Roa N2 Freewa	udu Taxi Rank pick-up passengers from all ma d Number P77 becoming P77/ 0 which become ay towards North and drive along as stated in F left into N2 Freeway North and proceed as sta	es P19 Route1	97/3 turn right into Roac I above. Alternatively, a	Number P78 then left into
		REVERSE	ROUTE:			
		Road Num	ber 68A in Durban drive backwards as stated a ber P188 or take an off ramp at Umkomaas ar ing point using the same forward route.	above nd join	route 1 then along N2 F Road Number P78 tow	Freeway either turn right into ards the left then drive back

		transport Department: Transport Province of KwaZulu-Natal		GAZETTE LGKZNG19-2017- AUG REGION: ALL			
1)	Application Number: APP0091490		2)	Gazette Number: LGKZNG19-2017-AUG			
3)	Applicant: DS NTOMBELA ID NO. 6404055708083 Association: UNITED TAXI ASSOCIATION		4)	Applicant Address: BOX 595 WATBURG KWAZULU NATAL 3233			
5)	Existing Licence Holder: NOT APPLICABLE ID NO. NOT APPLICABLE			Existing Licence Holder Address: NOT APPLICABLE			
7)	Type of appl	ication: NEW OPERATING LICENCE	8)	Operating Licence Number: LKNKZN0117616			
9)	Vehicle Type	: MINIBUS	10)	1 X 15 (SEATED) + 0 (STANDING)			
11)	Region: UMGUNGUNDLOVU						
12.1	1. CLAN SYNDICATE - PIETERMARITZBURG INBOUND From (Origin): Clan Syndicate (KPX0049) To (Destination): Queen Street Taxi Terminal (KPX0030) ROUTE: Unnamed Road,P56,P9,Unnamed Road,D239,P9,MR6,Bhambahta(Greytown),D73 Church,Old Market,Langalibalele,(Longmarket),Msukwana (East),Calcuta. OUTBOUND From (Origin):Queen Street Taxi Terminal (KP0030) To (Destination): Clan Syndicate - P526(KPX0049) ROUTE: Chutney,Church,Bhambatha(Greytown),D73MR6,P9,D239,Unnamed Road,P9,P526,Unnamed Road.						
12.2	 2.CRAMMOND / CLARIDGE INBOUND: From (Origin):Crammond - P9 /P526 (KP0083) To (Destination):Queen Street Taxi Terminal (KPX0030) ROUTE P9,Ottos Bluff,Bhambatha,(Greytown)Church,Old Market,Langalibalele,(Longmarket) Msukwana(East),Cacutta OUTBOUND From (Or9gin): Queen Street Taxi Terminal (KPX0030) To(Destination):Crammond - P9 /P526 (KPX0083) ROUTE: Chtney,Church,Bhambatha (Greutown),P9 						
12.3	INBOUND From (Orig To (Destin ROUTE: A2477,247 (Longmark OUTBOUI From (Orig To(Destin ROUTE:	gin):Mpolweni - Matshalini (KP0091) ation(): Queen Street Taxi terminal (KPX0030 76,2475,d708,d73,MR6,bHAMBATHA (Greyto ket,Msukwana (East),Calcutta.	own),Cl				



transport

Department: Transport **Province of KwaZulu-Natal**



REGION: ALL

12.4 CONDITIONS/RESTRICTIONS

1.Passengers may be picked up and/or set down only at designated Taxi Rank or Taxi Stop, which shall exclude Bus Stops.

2.Entry or ranking on private property is not permitted without permission of the Landlord, a copy of which must be supplied to the Board before issue operating license.

3.Without having entered into an agreement with other operators on a common route, as contemplated by section 88 (2) (B) of Act 22 of 2000, the picking up or setting down of passengers on such route is not permitted. A copy of such agreement must be supplied to the Board.

4.At ranks, whether on -street or off-street, only the taxis that can be accommodated in the demarcated area may occupy the rank, excess vehicles must hold elsewhere at designated holding areas.

5.Rank permits or letters of authority must be produced in respect of all ranks in municipal arrears, in particular major towns and cities.

6. The allocation of any route or portion of a route is subject to the condition that it has been approved and allocated in good faith and that such route will be invalid should it transpire that the route or portion thereof will, or has caused conflict due to it having been approved based on incorrect or false information supplied to the Board or as a result of an error. In such instance the operating license must be returned to the Board for correction.

7. The vehicle must be covered by motor vehicle insurance as well as personal liability insurance.

			transport Department: Transport Province of KwaZulu-Natal		GAZETTE LGKZNG19-2017- AUG REGION: ALL
1)	Ар	plication N	Number: APP0091521	2)	Gazette Number: LGKZNG19-2017-AUG
3)	ID	NO. 55082	A SINDANE 175658083 INANDA TAXI OWNERS ASSOCIATION	4)	Applicant Address: 7 DOUGLAS RD DURBAN NORTH KWA-ZULU NATAL 4051
5)			nce Holder: NOT APPLICABLE APPLICABLE	6)	Existing Licence Holder Address: NOT APPLICABLE
7)	Type of application: NEW OPERATING LICENCE			8)	Operating Licence Number: LGKZN1403000003
9)	Ve	hicle Type	: MINIBUS	10)	1 X 15 (SEATED) + 0 (STANDING)
11)	Re	gion: GRE	ATER NORTH		
12.1		FROM EMTSHEBHENI TAXI RANK ON MR25/MR93, ALONG MR93, AROUND THE CIRCLE, PROCEED TURNING RIGHT INTO M27, AND PROCEED TO AMATIKWE(SS), AND RETURN ALONG M27, TURN LEFT INTO MR93, ALONG MR93, INTO KWAMASHU HIGHWAY(M25), ALONG M25, RIGHT INTO N2, ALONG N2, LEFT INTO INANDA ROAD (M21) OFF-RAMP, LEFT INT INTO INANDA ROAD, ALONG INANDA ROAD, INTO SEA COW LAKE ROAD, RIGHT INTO NORTH COAST ROAD, INTO UMGENI ROAD.			
12.2		NYONI TH	WELENYE TO DURBAN		
		ALONG M RETURN HIGHWAY INANDA F	27, PASSING HLOLOHOLO AND PROCEED TO M27, ALONG M27, LEFT INTO MR93, AL ′(M25), ALONG M25, RIGHT INTO THE N2, I) ALON ONG N LEFT II OW LA	NTO INANDA ROAD(M21) OFF-RAMP, LEFT INT(AKE ROAD, RIGHT INTO NORTH COAST ROAD,
12.3		1. MTSEB	HENI TO DURBAN VIA EKUKHANYENI.		
		FROM EM CIRCLE, F RETURN A ALONG M LEFT INTO	PROCEED AND TURNING RIGHT INTO M27 ALONG M27, TURNING LEFT INTO MR93, A	', ALÓN Along Ning Li Dad, R	
12.4		1.4 MTSH	EBHENI TO DURBAN VIA NGOQOKAZI.		
		FROM TH CIRCLE, 1 HIGHWAY RAMP, LE WAY AND	FURNING RIGHT INTO M27, ALONG M27, LI Y(M25), TURN RIGHT INTO N2, ALONG THE IFT INTO M21, INTO SEA COW LAKE ROAD	EFT IN E N2, TI D, RIGH K, OR	NK ON MR25/MR93,ALONG MR93 AROUND THE ITO MR93/M25, ALONG M25, INTO KWA-MASHU 'URN LEFT INTO THE M21 (INANDA ROAD)OFF- HT INTO NORTH COAST ROAD, INTO SOLDIER'S RIGHT INTO LEOPOLD STREET, RIGHT INTO EED TO CENTENARY ROAD TAXI RANK.

MUNICIPAL NOTICES • MUNISIPALE KENNISGEWINGS

MUNICIPAL NOTICE 117 OF 2017



LOCAL MUNICIPALITY

PUBLIC NOTICE

EXTENSION PERIOD FOR APPLICATIONS FOR REBATES and DISCOUNT

2017/2018 FINANCIAL YEAR

Okhahlamba Local Municipality hereby as prescribed within the Municipal Property Rates Act and The Local Government: Municipal Systems Act 32 of 2000 supported by the Rates Policy and the Indigent Support Policy of Okhahlamba Local Municipality.

Calls for the public to apply in the prescribed manner on approved rebate application forms as follows:

- * Indigent Support Combined Household income not exceeding R4,120 p/month
- * Pensioners Rebate Combined Household income less than R 8,000.00 And not exceeding R 16,000.00

(Closing Date 30 September 2017)

Kindly be informed that strict criteria will be applied for these rebates.

Discount on Advance payments:

Persons who wish to settle their rates in advance by latest 30 September 2017 have to submit applications in writing by no later than 15 September 2017 in order to qualify for 5% discount. No formal application form needs to be completed. Please state your account number, name of registered owner and property description in all correspondence.

Emails for discount applications can be sent to:

celiwe.hadebe@okhahlamba.gov.za nqobile.mazibuko@okhahlamba.gov.za

Application forms for special rebates can be obtained from the offices below: (Original Documents should be returned to the Bergville Office no later than 30 September 2017) Winterton: Cashier Office Bergville: Rates Offices. Website: www.okhahlamba.org.za

Enquiries and comments:

Contact Person:
Telephone No.
Employer:

Miss. C. Hadebe (036) 4488000 The Municipal Manager Okhahlamba Local Municipality P.O. Box 71 BERGVILLE 3350

This gazette is also available free online at www.gpwonline.co.za

Printed by and obtainable from the Government Printer, Bosman Street, Private Bag X85, Pretoria, 0001. Contact Centre Tel: 012-748 6200. eMail: info.egazette@gpw.gov.za Publications: Tel: (012) 748 6053, 748 6061, 748 6065