

KwaZulu-Natal Province KwaZulu-Natal Provinsie

Isifundazwe saKwaZulu-Natali

# Provincial Gazette • Provinsiale Koerant • Igazethi Yesifundazwe


(Registered at the post office as a newspaper) • (As 'n nuusblad by die poskantoor geregistreer) (Irejistiwee njengephephandaba eposihhovisi)

# PIETERMARITZBURG

Vol. 12

25 JANUARY 2018 25 JANUARIE 2018 25 KUMASINGANA 2018 No. 1918

PART 1 OF 3



# **IMPORTANT NOTICE:**

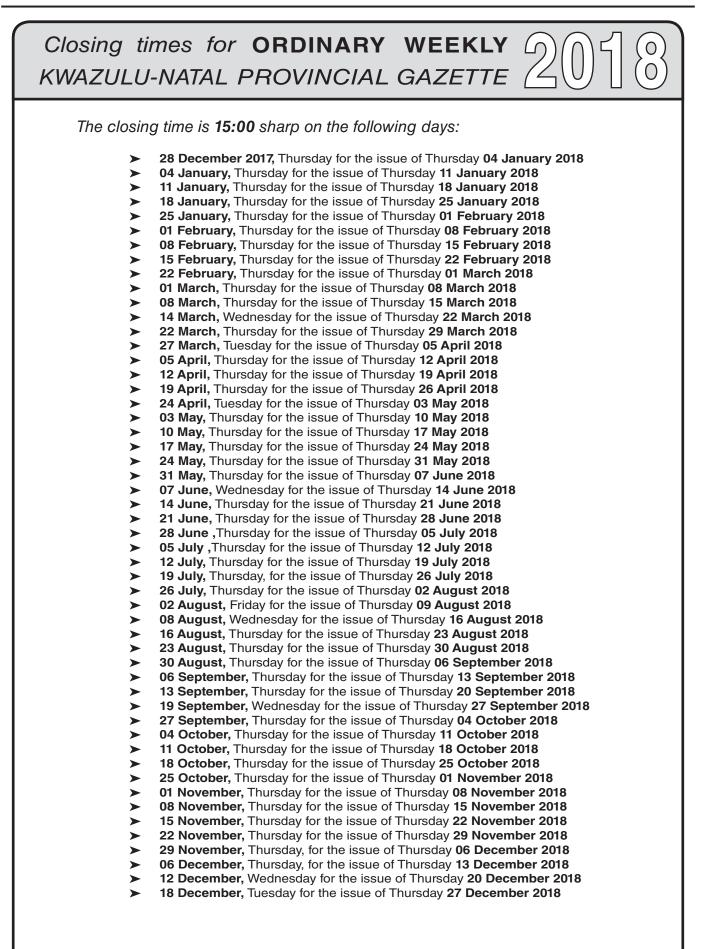
The Government Printing Works will not be held responsible for any errors that might occur due to the submission of incomplete / incorrect / illegible copy.

NO FUTURE QUERIES WILL BE HANDLED IN CONNECTION WITH THE ABOVE.

# CONTENTS

		Gazette	Page
		No.	No.
	GENERAL NOTICES • ALGEMENE KENNISGEWINGS		
2	Promotion of Administrative Justice Act (3/2000): Notice of application received for removal and relocation of primary betting business to other premises	1918	11
2	Promotion of Administrative Justice Act (3/2000): Kennisgewing van aansoek ontvang vir verwydering en verhouding van primêre weddery besigheid aan ander premies	1918	13
4	Road Carrier Permits: KwaZulu-Natal	1918	17
	MUNICIPAL NOTICES • MUNISIPALE KENNISGEWINGS		
2	Local Government: Municipal Property Rates Act (6/2004): Resolution on levying property rates in terms of section 14 of the Act: Municipal Resolution No: MAPCO: 131/13/17	1918	260

No. 1918 3



# LIST OF TARIFF RATES FOR PUBLICATION OF NOTICES COMMENCEMENT: 1 APRIL 2016

# NATIONAL AND PROVINCIAL

Notice sizes for National, Provincial & Tender gazettes 1/4, 2/4, 3/4, 4/4 per page. Notices submitted will be charged at R1000 per full page, pro-rated based on the above categories.

Pricing for National, Provincial - Variable Priced Notices					
Notice Type	Page Space	New Price (R)			
Ordinary National, Provincial	1/4 - Quarter Page	250.00			
Ordinary National, Provincial	2/4 - Half Page	500.00			
Ordinary National, Provincial	3/4 - Three Quarter Page	750.00			
Ordinary National, Provincial	4/4 - Full Page	1000.00			

# **EXTRA-ORDINARY**

All Extra-ordinary National and Provincial gazette notices are non-standard notices and attract a variable price based on the number of pages submitted.

The pricing structure for National and Provincial notices which are submitted as **Extra ordinary submissions** will be charged at **R3000** per page.

The **Government Printing Works** (**GPW**) has established rules for submitting notices in line with its electronic notice processing system, which requires the use of electronic *Adobe* Forms. Please ensure that you adhere to these guidelines when completing and submitting your notice submission.

# **CLOSING TIMES FOR ACCEPTANCE OF NOTICES**

- 1. The *Government Gazette* and *Government Tender Bulletin* are weekly publications that are published on Fridays and the closing time for the acceptance of notices is strictly applied according to the scheduled time for each gazette.
- 2. Please refer to the Submission Notice Deadline schedule in the table below. This schedule is also published online on the Government Printing works website <u>www.gpwonline.co.za</u>

All re-submissions will be subject to the standard cut-off times. All notices received after the closing time will be rejected.

Government Gazette Type	Publication Frequency	Publication Date	Submission Deadline	Cancellations Deadline
National Gazette	Weekly	Friday	Friday 15h00 for next Friday	Tuesday, 15h00 - 3 days prior to publication
Regulation Gazette	Weekly	Friday	Friday 15h00, to be published the following Friday	Tuesday, 15h00 - 3 days prior to publication
Petrol Price Gazette	As required	First Wednesday of the month	One week before publication	3 days prior to publication
Road Carrier Permits	Weekly	Friday	Thursday 15h00, to be published the following Friday	3 days prior to publication
Unclaimed Monies (justice, labour or lawyers)	January / As required 2 per year	Any	15 January / As required	3 days prior to publication
Parliament (acts, white paper, green paper)	As required	Any		3 days prior to publication
Manuals	As required	Any	None	None
State of Budget (National Treasury)	Monthly	Any	7 days prior to publication	3 days prior to publication
Legal Gazettes A, B and C	Weekly	Friday	One week before publication	Tuesday, 15h00 - 3 days prior to publication
Tender Bulletin	Weekly	Friday	Friday 15h00 for next Friday	Tuesday, 15h00 - 3 days prior to publication
Gauteng	Weekly	Wednesday	Two weeks before publication	3 days after submission deadline
Eastern Cape	Weekly	Monday	One week before publication	3 days prior to publication
Northern Cape	Weekly	Monday	One week before publication	3 days prior to publication
North West	Weekly	Tuesday	One week before publication	3 days prior to publication
KwaZulu-Natal	Weekly	Thursday	One week before publication	3 days prior to publication
Limpopo	Weekly	Friday	One week before publication	3 days prior to publication
Mpumalanga	Weekly	Friday	One week before publication	3 days prior to publication
Gauteng Liquor License Gazette	Monthly	Wednesday before the First Friday of the month	Two weeks before publication	3 days after submission deadline
Northern Cape Liquor License Gazette	Monthly	First Friday of the month	Two weeks before publication	3 days after submission deadline
National Liquor License Gazette	Monthly	First Friday of the month	Two weeks before publication	3 days after submission deadline
Mpumalanga Liquor License Gazette	2 per month	Second & Fourth Friday	One week before	3 days prior to publication

#### EXTRAORDINARY GAZETTES

3. *Extraordinary Gazettes* can have only one publication date. If multiple publications of an *Extraordinary Gazette* are required, a separate Z95/Z95Prov *Adobe* Forms for each publication date must be submitted.

## **NOTICE SUBMISSION PROCESS**

- 4. Download the latest *Adobe* form, for the relevant notice to be placed, from the **Government Printing Works** website <u>www.gpwonline.co.za</u>.
- 5. The *Adobe* form needs to be completed electronically using *Adobe Acrobat / Acrobat Reader*. Only electronically completed *Adobe* forms will be accepted. No printed, handwritten and/or scanned *Adobe* forms will be accepted.
- 6. The completed electronic *Adobe* form has to be submitted via email to <u>submit.egazette@gpw.gov.za</u>. The form needs to be submitted in its original electronic *Adobe* format to enable the system to extract the completed information from the form for placement in the publication.
- 7. Every notice submitted **must** be accompanied by an official **GPW** quotation. This must be obtained from the *eGazette* Contact Centre.
- 8. Each notice submission should be sent as a single email. The email **must** contain **all documentation relating to a particular notice submission**.
  - 8.1. Each of the following documents must be attached to the email as a separate attachment:
    - 8.1.1. An electronically completed Adobe form, specific to the type of notice that is to be placed.
      - 8.1.1.1. For National *Government Gazette* or *Provincial Gazette* notices, the notices must be accompanied by an electronic Z95 or Z95Prov *Adobe* form
      - 8.1.1.2. The notice content (body copy) **MUST** be a separate attachment.
    - 8.1.2. A copy of the official **Government Printing Works** quotation you received for your notice . (*Please see Quotation section below for further details*)
    - 8.1.3. A valid and legible Proof of Payment / Purchase Order: **Government Printing Works** account customer must include a copy of their Purchase Order. **Non-Government Printing Works** account customer needs to submit the proof of payment for the notice
    - 8.1.4. Where separate notice content is applicable (Z95, Z95 Prov and TForm 3, it should **also** be attached as a separate attachment. (*Please see the Copy Section below, for the specifications*).
    - 8.1.5. Any additional notice information if applicable.
- 9. The electronic *Adobe* form will be taken as the primary source for the notice information to be published. Instructions that are on the email body or covering letter that contradicts the notice form content will not be considered. The information submitted on the electronic *Adobe* form will be published as-is.
- 10. To avoid duplicated publication of the same notice and double billing, Please submit your notice ONLY ONCE.
- 11. Notices brought to **GPW** by "walk-in" customers on electronic media can only be submitted in *Adobe* electronic form format. All "walk-in" customers with notices that are not on electronic *Adobe* forms will be routed to the Contact Centre where they will be assisted to complete the forms in the required format.
- 12. Should a customer submit a bulk submission of hard copy notices delivered by a messenger on behalf of any organisation e.g. newspaper publisher, the messenger will be referred back to the sender as the submission does not adhere to the submission rules.

# QUOTATIONS

- 13. Quotations are valid until the next tariff change.
  - 13.1. Take note: GPW's annual tariff increase takes place on 1 April therefore any quotations issued, accepted and submitted for publication up to 31 March will keep the old tariff. For notices to be published from 1 April, a quotation must be obtained from GPW with the new tariffs. Where a tariff increase is implemented during the year, GPW endeavours to provide customers with 30 days' notice of such changes.
- 14. Each quotation has a unique number.
- 15. Form Content notices must be emailed to the eGazette Contact Centre for a quotation.
  - 15.1. The *Adobe* form supplied is uploaded by the Contact Centre Agent and the system automatically calculates the cost of your notice based on the layout/format of the content supplied.
  - 15.2. It is critical that these *Adobe* Forms are completed correctly and adhere to the guidelines as stipulated by **GPW**.

## 16. APPLICABLE ONLY TO GPW ACCOUNT HOLDERS:

- 16.1. GPW Account Customers must provide a valid GPW account number to obtain a quotation.
- 16.2. Accounts for **GPW** account customers **must** be active with sufficient credit to transact with **GPW** to submit notices.
  - 16.2.1. If you are unsure about or need to resolve the status of your account, please contact the GPW Finance Department prior to submitting your notices. (If the account status is not resolved prior to submission of your notice, the notice will be failed during the process).

## 17. APPLICABLE ONLY TO CASH CUSTOMERS:

- 17.1. Cash customers doing **bulk payments** must use a **single email address** in order to use the **same proof of payment** for submitting multiple notices.
- 18. The responsibility lies with you, the customer, to ensure that the payment made for your notice(s) to be published is sufficient to cover the cost of the notice(s).
- 19. Each quotation will be associated with one proof of payment / purchase order / cash receipt.
  - 19.1. This means that the quotation number can only be used once to make a payment.

# COPY (SEPARATE NOTICE CONTENT DOCUMENT)

- 20. Where the copy is part of a separate attachment document for Z95, Z95Prov and TForm03
  - 20.1. Copy of notices must be supplied in a separate document and may not constitute part of any covering letter, purchase order, proof of payment or other attached documents.

The content document should contain only one notice. (You may include the different translations of the same notice in the same document).

20.2. The notice should be set on an A4 page, with margins and fonts set as follows:

Page size = A4 Portrait with page margins: Top = 40mm, LH/RH = 16mm, Bottom = 40mm; Use font size: Arial or Helvetica 10pt with 11pt line spacing;

Page size = A4 Landscape with page margins: Top = 16mm, LH/RH = 40mm, Bottom = 16mm; Use font size: Arial or Helvetica 10pt with 11pt line spacing;

# CANCELLATIONS

- 21. Cancellation of notice submissions are accepted by GPW according to the deadlines stated in the table above in point 2. Non-compliance to these deadlines will result in your request being failed. Please pay special attention to the different deadlines for each gazette. Please note that any notices cancelled after the cancellation deadline will be published and charged at full cost.
- 22. Requests for cancellation must be sent by the original sender of the notice and must accompanied by the relevant notice reference number (N-) in the email body.

#### **A**MENDMENTS TO NOTICES

23. With effect from 01 October 2015, **GPW** will not longer accept amendments to notices. The cancellation process will need to be followed according to the deadline and a new notice submitted thereafter for the next available publication date.

# REJECTIONS

- 24. All notices not meeting the submission rules will be rejected to the customer to be corrected and resubmitted. Assistance will be available through the Contact Centre should help be required when completing the forms. (012-748 6200 or email info.egazette@gpw.gov.za). Reasons for rejections include the following:
  - 24.1. Incorrectly completed forms and notices submitted in the wrong format, will be rejected.
  - 24.2. Any notice submissions not on the correct Adobe electronic form, will be rejected.
  - 24.3. Any notice submissions not accompanied by the proof of payment / purchase order will be rejected and the notice will not be processed.
  - 24.4. Any submissions or re-submissions that miss the submission cut-off times will be rejected to the customer. The Notice needs to be re-submitted with a new publication date.

#### **A**PPROVAL OF NOTICES

- 25. Any notices other than legal notices are subject to the approval of the Government Printer, who may refuse acceptance or further publication of any notice.
- 26. No amendments will be accepted in respect to separate notice content that was sent with a Z95 or Z95Prov notice submissions. The copy of notice in layout format (previously known as proof-out) is only provided where requested, for Advertiser to see the notice in final Gazette layout. Should they find that the information submitted was incorrect, they should request for a notice cancellation and resubmit the corrected notice, subject to standard submission deadlines. The cancellation is also subject to the stages in the publishing process, i.e. If cancellation is received when production (printing process) has commenced, then the notice cannot be cancelled.

# **GOVERNMENT PRINTER INDEMNIFIED AGAINST LIABILITY**

- 27. The Government Printer will assume no liability in respect of-
  - 27.1. any delay in the publication of a notice or publication of such notice on any date other than that stipulated by the advertiser;
  - 27.2. erroneous classification of a notice, or the placement of such notice in any section or under any heading other than the section or heading stipulated by the advertiser;
  - 27.3. any editing, revision, omission, typographical errors or errors resulting from faint or indistinct copy.

#### LIABILITY OF ADVERTISER

28. Advertisers will be held liable for any compensation and costs arising from any action which may be instituted against the Government Printer in consequence of the publication of any notice.

# **C**USTOMER INQUIRIES

Many of our customers request immediate feedback/confirmation of notice placement in the gazette from our Contact Centre once they have submitted their notice – While **GPW** deems it one of their highest priorities and responsibilities to provide customers with this requested feedback and the best service at all times, we are only able to do so once we have started processing your notice submission.

**GPW** has a 2-working day turnaround time for processing notices received according to the business rules and deadline submissions.

Please keep this in mind when making inquiries about your notice submission at the Contact Centre.

- 29. Requests for information, quotations and inquiries must be sent to the Contact Centre ONLY.
- 30. Requests for Quotations (RFQs) should be received by the Contact Centre at least **2 working days** before the submission deadline for that specific publication.

#### **PAYMENT OF COST**

- 31. The Request for Quotation for placement of the notice should be sent to the Gazette Contact Centre as indicated above, prior to submission of notice for advertising.
- 32. Payment should then be made, or Purchase Order prepared based on the received quotation, prior to the submission of the notice for advertising as these documents i.e. proof of payment or Purchase order will be required as part of the notice submission, as indicated earlier.
- 33. Every proof of payment must have a valid **GPW** quotation number as a reference on the proof of payment document.
- 34. Where there is any doubt about the cost of publication of a notice, and in the case of copy, an enquiry, accompanied by the relevant copy, should be addressed to the Gazette Contact Centre, **Government Printing Works**, Private Bag X85, Pretoria, 0001 email: <u>info.egazette@gpw.gov.za</u> before publication.
- 35. Overpayment resulting from miscalculation on the part of the advertiser of the cost of publication of a notice will not be refunded, unless the advertiser furnishes adequate reasons why such miscalculation occurred. In the event of underpayments, the difference will be recovered from the advertiser, and future notice(s) will not be published until such time as the full cost of such publication has been duly paid in cash or electronic funds transfer into the **Government Printing Works** banking account.
- 36. In the event of a notice being cancelled, a refund will be made only if no cost regarding the placing of the notice has been incurred by the **Government Printing Works**.
- 37. The **Government Printing Works** reserves the right to levy an additional charge in cases where notices, the cost of which has been calculated in accordance with the List of Fixed Tariff Rates, are subsequently found to be excessively lengthy or to contain overmuch or complicated tabulation.

# **PROOF OF PUBLICATION**

- 38. Copies of any of the *Government Gazette* or *Provincial Gazette* can be downloaded from the **Government Printing Works** website <u>www.gpwonline.co.za</u> free of charge, should a proof of publication be required.
- 39. Printed copies may be ordered from the Publications department at the ruling price. The **Government Printing Works** will assume no liability for any failure to post or for any delay in despatching of such *Government Gazette*(s).

# **GOVERNMENT PRINTING WORKS CONTACT INFORMATION**

Destal Address.	CDW Dealting Detailer
Postal Address:	GPW Banking Details:
Private Bag X85	Bank: ABSA Bosman Street
Pretoria	Account No.: 405 7114 016
0001	Branch Code: 632-005
ions: Gazette Submissions:	E-mail: submit.egazette@gpw.gov.za
tact: Gazette Contact Centre:	E-mail: info.egazette@gpw.gov.za
	Tel: 012-748 6200
Mrs M. Toka:	E-mail: subscriptions@gpw.gov.za
	Tel: 012-748-6066 / 6060 / 6058
	Fax: 012-323-9574
	Pretoria

# GENERAL NOTICES • ALGEMENE KENNISGEWINGS

# **NOTICE 2 OF 2018**



# KWAZULU-NATAL GAMING AND BETTING BOARD

# NOTICE OF APPLICATION RECEIVED FOR REMOVAL AND RELOCATION OF PRIMARY BETTING BUSINESS TO OTHER PREMISES

In terms of sections 4(1) (b) and 4(3), read with section 4(4) of the Promotion of Administrative Justice Act, 2000 (Act No.3 of 2000) as amended, notice is hereby given of the application in terms of Sections 44 (1) and 120 (1) of the KwaZulu-Natal Gaming and Betting Act, 2010 (Act No.8 of 2010) for the relocation of the below mentioned primary betting business, the full particulars of the applicant are set out in the table below:

APPLICANT AND TYPE OF LICENCE	CURRENT LOCATION OF PREMISES	PROPOSED LOCATION OF PREMISES
WORLD SPORT BETTING KZN (PTY) LTD – BOOKMAKER LICENCE	252/6 MAIN ROAD CHELMSFORD HOTEL IN TONGAAT	9 LAURA STREET TONGAAT

## 1. Public inspection of application

The above mentioned application will, subject to any ruling by the Board to the contrary in accordance with the provisions of section 34(2) to (3) of the KwaZulu-Natal Gaming and Betting Act No. 08 of 2010, be open for public inspection at the offices of the Board at the address mentioned below for the period from the **25<sup>th</sup>** January 2018 to 22<sup>nd</sup> February 2018.

oard

Or

KwaZulu-Natal Gaming & Betting Board 22 Dorothy Nembe Street 18<sup>th</sup> Floor, Marine Building DURBAN 4001

## 2. Invitation to lodge representations

Interested persons are hereby invited to lodge any representations in respect of this application by no later than **16:00** on the **22<sup>nd</sup> February 2018**. Representations should be in writing and must contain at least the following information:

- (a) The name of the applicant to whom the representations relate.
- (b) The ground(s) on which representations are made.
- (c) The name, address telephone number of the person submitting the representations.
- (d) An indication as to whether or not the person making the representations wishes to make oral representations should the Board later decide to hold a public hearing into the application.

Any representations that do not contain all of the information referred to in paragraph 3 above, will be deemed not to have been lodged with the Board and will not be considered by the Board.

Representations should be addressed to:

KwaZulu-Natal Gaming & Betting Board The Chief Executive Officer 330 Langalibalele Street Natalia Pietermaritzburg 3201

Or faxed to: (033) 342 7853.

**KENNISGEWING 2 VAN 2018** 



#### KWAZULU-NATAL DOBBELARY EN WEDDERY RAAD

#### KENNISGEWING VAN AANSOEK ONTVANG VIR VERWYDERING EN VERHOUDING VAN PRIMÊRE WEDDERY BESIGHEID AAN ANDER PREMIES

Ingevolge van artikel 4(1) (b) en 4(3), saamgelees met artikel 4(4) van die Promotion of Administrative Justice Act, 2000 (Act No.3 of 2000) soos gewysig, kennisgewing word hiermee gegee van die aansoek ontvang ingevolge artikels 44 (1) en 120 (1) van die KwaZulu-Natal Dobbelary en Weddery Wet, 2010 (Wet No 8 van 2010) vir die hervestiging van die onderstaande primêre weddery besigheid, die volledige besonderhede van die aansoeker word in die tabel hieronder uiteengesit:

APPLICANT EN SOORT LISENSIE	HUIDIGE ADRES	VOORGESTELDE ADRES
WORLD SPORT BETTING KZN (PTY) LTD – BOOKMAKER LICENCE	252/6 MAIN ROAD CHELMSFORD HOTEL IN TONGAAT	9 LAURA STREET TONGAAT

#### 1. Openbare inspeksie van aansoek

Die aansoek lê, behoudens enige teenstrydige reëling deur die raad in ooreenstemming met die bepalings van artikel 34(2) om (3) van die KwaZulu-Natal Dobbelary en Weddery Wet, 2010 (Wet No. 08 van 2010), vir openbare inspeksie ter insae by die kantoor van die Raad by die ondergemelde adres vir die tydperk van 25<sup>th</sup> January 2018 om 22 Februarie 2017.

KwaZulu-Natal Gaming & Betting Board Ground Floor (South Tower) Room G135 Natalia Building 330 Langalibalele Street PIETERMARITZBURG, 3201

Or

KwaZulu-Natal Gaming & Betting Board 22 Dorothy Nembe Street 18<sup>th</sup> Floor, Marine Building DURBAN 4001

#### 3. Uitnodiging om vertoë te rig

Belanghebbende persone word hierby uitgenooi om enige vertoë ten opsigte van die aansoeker te rig teen nie later as **16:00** op **22 Februarie 2018**. Vertoë moet skriftelik geskied en moet minstens die volgende inligting bevat:

- (a) Die name van die aansoeker waarop die vertoë betrekking het;
- (b) Die grond(e) waarop die vertoë berus;
- (c) Die naam, adres en telefoonnommer van die persoon wat die vertoë rig en
- (d) 'n Aanduiding of die persoon wat die vertoë rig ook mondelikse vertoë wil rig, aldan nie, wanneer die raad die aansoek aanhoor.

Enige vertoë wat nie al die besonderhede bevat wat in paragraaf 3 vermeld word nie, sal geag word nie by die raad ingedien te wees nie en sal nie deur die raad oorweeg word nie..

Vertoë moet gerig word aan:

Die Hoof- Uitvoerende Beampte KwaZulu-Natal Dobbelary en Weddery Raad Private sak 9102 Pietermaritzburg 3200

Of per faks gestuur word na: (033) 342-7853





# IBHODI YEZOKUGEMBULA YAKWAZULU-NATALI

# ISAZISO NGESICELO ESAMUKELIWE SOKUSHINTSHWA KWENDAWO YOKUSEBENZELA

Ngokwesigaba 4(1)(b) no 4(3), sifundwa nesigaba 4(4) ngaphansi koMthetho oKhuthaza Ukwaziswa koMphakathi (uMthetho No. 3 ka 2000), nangokwe sigaba 44(1) kanye nesigaba 120(1) ngaphansi koMthetho wezokuGembula waKwaZulu-Natali, (uMthetho No. 08 ka 2010), ngalokhu lapha kunikezwa isaziso ngesicelo sokushintshwa kwendawo yokugembula. Ngenzansi igama lenkampani efake isicelo kanye nekheli layo:

UMFAKISICELO NOHLOBO LWELAYISENSE	INDAWO YOKUSEBENZELA YAMANJE	INDAWO OKUZOTHUTHELWA KUYONA
WORLD SPORT BETTING KZN (PTY) LTD – BOOKMAKER LICENCE	252/6 MAIN ROAD CHELMSFORD HOTEL IN TONGAAT	9 LAURA STREET TONGAAT

#### 1. Ukuhlolwa kwesicelo ngumphakathi

Lesi sicelo esibalulwe ngenhla, kuye ngokuhambisana nanoma yisiphi isinqumo seBhodi esiphikisayo ngokwezinhlinzeko zesigaba 34(2) kuya ku (3) soMthetho wezokuGembula waKwaZulu-Natali ka 2010 (uMthetho No. 08 ka 2010), sizovuleleka ukubonwa ngumphakathi emahhovisi eBhodi kuleli kheli elibhalwe ngezansi kusukela ngomhlaka **25 kuMasingana 2018** kuya kumhlaka **22 kuNhlolanja 2018**:

KwaZulu-Natal Gaming & Betting Board Ground Floor (South Tower) Room G135 Natalia Building 330 Langalibalele Street PIETERMARITZBURG, 3201

Or

KwaZulu-Natal Gaming & Betting Board 22 Dorothy Nembe Street 18<sup>th</sup> Floor, Marine Building DURBAN 4001

#### 2. Isimemo sokwenza izethulo

Abantu abanentshisekelo bayamenywa ukuba benze izethulo ungakadluli umhlaka **22 kuNhlolanja 2018** ngaphambi **kwehora lesine ntambama**. Izethulo kufanele zibhalwe futhi zibe nalemininingwane elandelayo:

- (a) Igama lomfakisicelo izethulo eziqondene naye;
- (b) Izizathu izethulo ezenziwa ngaphansi kwazo;
- (c) Igama, ikheli kanye nenombolo yocingo yomuntu oletha izethulo; kanye;
- (d) Nokubalula ukuthi umuntu owenza izethulo uyafisa ukwenza izethulo ngomlomo uma iBhodi lingase licabange ukuvula isigcawu somphakathi sokulalelwa kwalesisicelo.

Noma iziphi izethulo ezingaluqukethe lonke lolu lwazi olubalulwe endimeni 3 ngenhla zizothathwa ngokuthi azikaze zethulwe kwiBhodi futhi iBhodi angeke izicubungule.

# Izethulo kufanele zithunyelwe ku:

KwaZulu-Natal Gaming & Betting Board The Chief Executive Officer 330 Langalibalele Street Natalia Pietermaritzburg 3201

Noma zithunyelwe ngesikhahlamezi kule nombolo: (033) 342 7853

			<b>transport</b> Department: Transport Province of KwaZulu-Natal		<b>GAZETTE</b> LGKZNG71-2018-JAN REGION: ALL
1)	Ар	plication N	lumber: APP0041166	2)	Gazette Number: LGKZNG71-2018-JAN
3)	ID I	plicant: S NO. 74122 sociation:		4)	Applicant Address: P O BOX 911 MOUNT EDGECOMBE KWA-ZULU NATAL 4300
5)	Exi ID I	isting Lice NO. NOT A	nce Holder: NOT APPLICABLE APPLICABLE	6)	Existing Licence Holder Address: NOT APPLICABLE
7)	Тур	oe of appli	cation: ADD AUTHORISATIONS/ROUTES	8)	<b>Operating Licence Number:</b> LGKZN1403001610
9)		• •	: NOT AVAILABLE	10)	1 X 15 (SEATED) + 0 (STANDING)
11) 12.1		-	ATER NORTH		
	1 SOUTHGATE TO GLEN ANIL FROM UNOFFICIAL TAXI RANK OPPOSITE WHITE HOUSE SHOPPING CENTRE, INTO R102, RIGHT TO STONEBRIDGE, LEFT TO RISEGATE RIGHT TO RISEGATE, LEFT TO STONEBRIDGE, RIGHT TO PARK MEADE, RIGHT TO GREEN BURRY, LEFT TO TOWER ROAD, LEFT TO CARDINAL ROAD, RIGHT TO STONEBRIDGE DRIVE, LEFT TO ACARA STREET LEFT TO RED BERRY DRIVE, BECOMES 1ST MAIN STREET, INTO RUSTON STREET, RIGHT TO RED BURRY, LEFT TO ROCKFORD, LEFT TO PHOENIX HIGHWAY, RIGHT TO R102, (CHRIS HANI DRIVE) RIGHT TO MOUNT MORIAH DRIVE, LEFT TO SIMUNYE ROAD, LEFT TO INDEPENDENCE SQUARE, INTO MELA STREET, LEFT TO MOUNT MORIAH DRIVE, LEFT TO DOLOFIYA DRIVE, RIGHT TO IMBATHI WAY, LEFT TO UMKHABA ROAD, RIGHT TO LDOLOFIYA DRIVE, LEFT TO VELABAHLEKE, RIGHT TO UBUKHWEBEZANE, RIGHT TO CHRIS HANI ROAD (OLD NORTH COAST ROAD, RIGHT TO MOUNT MORIAH DRIVE INTO R102, RIGHT TO CHRIS HANI ROAD (OLD NORTH COAST ROAD), PICK UP AND SET DOWN PASSENGERS, RETURN ON OLD NORTH COAST ROAD INTO R102 TO UNOFFICIAL TAXI RANK OPPOSITE WHITEHOUSE SHOPPING CENTRE.				
12.2	<ul> <li>SOUTHGATE TO KWAMASHU STATION FROM UNOFFICIAL TAXI RANK OPPOSITE WHITE HOUSE SHOPPING CENTRE, INTO R102, RIGHT TO STONEBRIDGE, LEFT TO RISEGATE RIGHT TO RISEGATE, LEFT TO STONEBRIDGE, RIGHT TO PARK MEADE, RIGHT TO GREEN BURRY, LEFT TO TOWER ROAD, LEFT TO CARDINAL ROAD, RIGHT TO STONEBRIDGE DRIVE, LEFT TO ACARA STREET LEFT TO RED BERRY DRIVE, BECOMES 1ST MAIN STREET, INTO RUSTON STREET, RIGHT TO RED BURRY, LEFT TO MOUNT MORIAH DRIVE, LEFT TO PHOENIX HIGHWAY, RIGHT TO R102, (CHRIS HANI DRIVE) RIGHT TO MOUNT MORIAH DRIVE, LEFT TO SIMUNYE ROAD, LEFT TO INDEPENDENCE SQUARE, INTO MELA STREET, LEFT TO MOUNT MORIAH DRIVE, LEFT TO DOLOFIYA DRIVE, RIGHT TO IMBATHI WAY, LEFT TO UMKHABA ROAD, RIGHT TO IDOLOFIYA DRIVE, LEFT TO VELABAHLEKE, RIGHT TO UBUKHWEBEZANE, RIGHT TO UMNUMZANE, LEFT TO DOLOFIYA ROAD, RIGHT TO MOUNT MORIAH DRIVE RIGHT TO MOUNT MORIAH DRIVE, INTO R102, RIGHT TO CHRIS HANI ROAD (OLD NORTH COAST ROAD), TO M25, CURNICK NDLOVU, LEFT TO MALANDELA ROAD, INTO KWAMASHU STATION TAXI RANK AND RETURN ON THE SAME ROUTE.</li> <li>ALTERNATIVE ROUTE FROM CHRIS HANI ROAD (R102, INTO PROVINCIAL ROAD, BECOMING DUMISANE MAKHAYE ROAD, RIGHT TO QUEEN NANDI DRIVE, LEFT TO MALANDELA ROAD, INTO KWAMASHU STATION AND RETURN ON THE SAME ROUTE TO WHITEHOUSE TAXI RANK IN SOUTHGATE ON THE SAME ROUTE.</li> </ul>				



transport

Department: Transport **Province of KwaZulu-Natal**  GAZETTE LGKZNG71-2018-JAN REGION: ALL

12.3 SOUTHGATE TO INDUSTRIAL PARK FROM UNOFFICIAL TAXI RANK OPPOSITE WHITE HOUSE SHOPPING CENTRE, INTO R102, RIGHT TO STONEBRIDGE, LEFT TO RISEGATE RIGHT TO RISEGATE, LEFT TO STONEBRIDGE, RIGHT TO PARK MEADE, RIGHT TO GREEN BURRY, LEFT TO TOWER ROAD, LEFT TO CARDINAL ROAD, RIGHT TO STONEBRIDGE DRIVE, LEFT TO ACARA STREET, LEFT TO RED BERRY DRIVE, BECOMES 1ST MAIN STREET, INTO RUSTON STREET, RIGHT TO RED BURRY, LEFT TO ROCKFORD, LEFT TO PHOENIX HIGHWAY, RIGHT TO R102, (CHRIS HANI DRIVE) RIGHT TO MOUNT MORIAH DRIVE, LEFT TO SIMUNYE ROAD, LEFT TO INDEPENDENCE SQUARE, INTO MELA STREET, LEFT TO MT MORIAH DRIVE, LEFT TO DOLOFIYA DRIVE, RIGHT TO IMBATHI WAY, LEFT TO UMKHABA ROAD, RIGHT TO IDOLOFIYA DRIVE, PICK UP AND SET DOWN PASSENGERS, LEFT TO VELABAHLEKE, PICK UP AND SET DOWN PASSENGERS, RIGHT TO UBUKHWEBEZANE ROAD, PICK UP AND SET DOWN PASSENGERS, RIGHT TO UMNUMZANE ROAD, PICK UP AND SET DOWN PASSENGERS LEFT TO IDOLOFIYA ROAD, PICK UP AND SET DOWN PASSENGERS, RIGHT TO R102, LEFT TO PHOENIX HIGHWAY, PICK UP PASSENGERS, LEFT TO ABERDARE DRIVE, RIGHT TO ABERDARE DRIVE, LEFT TO PREMIER PLACE, LEFT TO ABERDARE DRIVE, RIGHT TO PHOENIX HIGHWAY (SPINE ROAD), JOIN HILL HEAD DRIVE INTO WHITE HOUSE TAXI RANK. 12.4 SOUTHGATE TO ROADHOUSE FROM UNOFFICIAL TAXI RANK OPPOSITE WHITE HOUSE SHOPPING CENTRE, INTO R102, RIGHT TO STONEBRIDGE, LEFT TO RISEGATE RIGHT TO RISEGATE, LEFT TO STONEBRIDGE, RIGHT TO PARK MEADE, RIGHT TO GREEN BURRY, LEFT TO TOWER ROAD, LEFT TO CARDINAL ROAD, RIGHT TO STONEBRIDGE DRIVE, LEFT TO ACARA STREET, LEFT TO RED BERRY DRIVE, BECOMES 1ST MAIN STREET. INTO RUSTON STREET. RIGHT TO RED BURRY. LEFT TO ROCKFORD. LEFT TO PHOENIX HIGHWAY, RIGHT TO R102, (CHRIS HANI DRIVE) RIGHT TO MOUNT MORIAH DRIVE, LEFT TO SIMUNYE ROAD, LEFT TO INDEPENDENCE SQUARE, INTO MELA STREET, LEFT TO MT MORIAH DRIVE, LEFT TO DOLOFIYA DRIVE, RIGHT TO IMBATHI WAY, LEFT TO UMKHABA ROAD, RIGHT TO IDOLOFIYA DRIVE, LEFT TO VELABAHLEKE RIGHT TO UBUKHWEBEZANE ROAD, RIGHT TO UMNUMZANE ROAD, LEFT TO DOLOFIYA ROAD, RIGHT TO MOUNT MORIAH DRIVE INTO R102, LEFT TO OLD NORTH COAST ROAD, LEFT TO CHRIS HANI ROAD, RIGHT TO SEACOW LAKE ROAD BECOMING, INANDA ROAD, LEFT TO WILLOW FIELD ROAD, RIGHT TO ASHFIELD ROAD, RIGHT TO PALMFIELD ROAD, RIGHT TO INANDA ROAD, INTO NORTH COAST ROAD, RIGHT TO R102, INTO WHITEHOUSE TAXI RANK 12.5 SOUTHGATE TO PINETOWN FROM UNOFFICIAL TAXI RANK OPPOSITE WHITE HOUSE SHOPPING CENTRE, INTO R102, RIGHT TO STONEBRIDGE, LEFT TO RISEGATE RIGHT TO RISEGATE, LEFT TO STONEBRIDGE, RIGHT TO PARK MEADE, RIGHT TO GREEN BURRY, LEFT TO TOWER ROAD, LEFT TO CARDINAL ROAD, RIGHT TO STONEBRIDGE DRIVE, LEFT TO ACARA STREET, LEFT TO RED BERRY DRIVE, BECOMES 1ST MAIN STREET, INTO RUSTON STREET, RIGHT TO RED BURRY, LEFT TO ROCKFORD, LEFT TO PHOENIX HIGHWAY, RIGHT TO R102, (CHRIS HANI DRIVE) RIGHT TO MOUNT MORIAH DRIVE, LEFT TO SIMUNYE ROAD, LEFT TO INDEPENDENCE SQUARE, INTO MELA STREET, LEFT TO MT MORIAH DRIVE, LEFT TO DOLOFIYA DRIVE, RIGHT TO MOUNT MORIAH DRIVE, RIGHT TO R102, PROCEED TO PROVINCIAL ROAD, INTO DUMISANE MAKHAYE DRIVE, INTO DUNKELMAN ROAD, RIGHT TO SHEPSTONE ROAD, (QASHANA KHUZWAYO ROAD), INTO BEVISS ROAD, RIGHT TO OLD MAIN ROAD, (JOSIAH GUMEDE ROAD), LEFT TO MOODIE STREET, RIGHT TO HILL STREET TAXI RANK AND RETURN ON THE SAME ROUTE TO SOUTHGATE.

		transport         Department:         Transport         Province of KwaZulu-Natal		<b>GAZETTE</b> LGKZNG71-2018-JAN REGION: ALL
1)	Application	Number: APP0041168	2)	Gazette Number: LGKZNG71-2018-JAN
3)	Applicant: ID NO. 7412 Association		4)	Applicant Address: P O BOX 911 MOUNT EDGECOMBE KWA-ZULU NATAL 4300
5)		ence Holder: NOT APPLICABLE APPLICABLE	6)	Existing Licence Holder Address: NOT APPLICABLE
7)	Type of app	Dication: ADD AUTHORISATIONS/ROUTES	8)	<b>Operating Licence Number:</b> LGKZN1403000822
9)		e: MINIBUS	10)	1 X 9 (SEATED) + 0 (STANDING)
11) 12.1				
	SOUTHGATE TO GLEN ANIL FROM UNOFFICIAL TAXI RANK OPPOSITE WHITE HOUSE SHOPPING CENTRE, INTO R102, RIGHT TO STONEBRIDGE, LEFT TO RISEGATE RIGHT TO RISEGATE, LEFT TO STONEBRIDGE, RIGHT TO PARK MEADE, RIGHT TO GREEN BURRY, LEFT TO TOWER ROAD, LEFT TO CARDINAL ROAD, RIGHT TO STONEBRIDGE DRIVE, LEFT TO ACARA STREET LEFT TO RED BERRY DRIVE, BECOMES 1ST MAIN STREET, INTO RUSTON STREET, RIGHT TO RED BURRY, LEFT TO ROCKFORD, LEFT TO PHOENIX HIGHWAY, RIGHT TO R102, (CHRIS HANI DRIVE) RIGHT TO MOUNT MORIAH DRIVE, LEFT TO SIMUNYE ROAD, LEFT TO INDEPENDENCE SQUARE, INTO MELA STREET, LEFT TO MOUNT MORIAH DRIVE, LEFT TO DOLOFIYA DRIVE, RIGHT TO IMBATHI WAY, LEFT TO UMKHABA ROAD, RIGHT TO LDOLOFIYA DRIVE, LEFT TO VELABAHLEKE, RIGHT TO UBUKHWEBEZANE, RIGHT TO UMNUMZANE, LEFT TO DOLOFIYA ROAD, RIGHT TO MOUNT MORIAH DRIVE INTO R102, RIGHT TO CHRIS HANI ROAD (OLD NORTH COAST ROAD), PICK UP AND SET DOWN PASSENGERS, RETURN ON OLD NORTH COAST ROAD INTO R102 TO UNOFFICIAL TAXI RANK OPPOSITE WHITEHOUSE SHOPPING CENTRE.			
12.2	FROM U STONEE MEADE, STONEE STREET HIGHWA ROAD, L TO DOL LEFT TO ROAD, I CHRIS H ROAD, I ALTERN FROM C RIGHT 1	EFT TO INDEPENDENCE SQUARE, INTÓ ME OFIYA DRIVE, RIGHT TO IMBATHI WAY, LEF O VELABAHLEKE, RIGHT TO UBUKHWEBEZA RIGHT TO MOUNT MORIAH DRIVE RIGHT TO IANI ROAD (OLD NORTH COAST ROAD), TO NTO KWAMASHU STATION TAXI RANK AND ATIVE ROUTE HRIS HANI ROAD (R102, INTO PROVINCIAL	GATE ROA FT TO JRRY, GHT TO LA ST T TO L NE, R MOUI M25, ( RETU ROAD ELA RO	, LEFT TO STONEBRIDGE, RIGHT TO PARK D, LEFT TO CARDINAL ROAD, RIGHT TO RED BERRY DRIVE, BECOMES 1ST MAIN LEFT TO ROCKFORD, LEFT TO PHOENIX D MOUNT MORIAH DRIVE, LEFT TO SIMUNYE REET, LEFT TO MOUNT MORIAH DRIVE, LEFT JMKHABA ROAD, RIGHT TO IDOLOFIYA DRIVE, IGHT TO UMNUMZANE, LEFT TO DOLOFIYA NT MORIAH DRIVE, INTO R102, RIGHT TO CURNICK NDLOVU, LEFT TO MALANDELA RN ON THE SAME ROUTE. , BECOMING DUMISANE MAKHAYE ROAD, DAD, INTO KWAMASHU STATION AND RETURN



transport

Department: Transport **Province of KwaZulu-Natal**  GAZETTE LGKZNG71-2018-JAN REGION: ALL

12.3 SOUTHGATE TO INDUSTRIAL PARK FROM UNOFFICIAL TAXI RANK OPPOSITE WHITE HOUSE SHOPPING CENTRE, INTO R102, RIGHT TO STONEBRIDGE, LEFT TO RISEGATE RIGHT TO RISEGATE, LEFT TO STONEBRIDGE, RIGHT TO PARK MEADE, RIGHT TO GREEN BURRY, LEFT TO TOWER ROAD, LEFT TO CARDINAL ROAD, RIGHT TO STONEBRIDGE DRIVE, LEFT TO ACARA STREET, LEFT TO RED BERRY DRIVE, BECOMES 1ST MAIN STREET, INTO RUSTON STREET, RIGHT TO RED BURRY, LEFT TO ROCKFORD, LEFT TO PHOENIX HIGHWAY, RIGHT TO R102, (CHRIS HANI DRIVE) RIGHT TO MOUNT MORIAH DRIVE, LEFT TO SIMUNYE ROAD, LEFT TO INDEPENDENCE SQUARE, INTO MELA STREET, LEFT TO MT MORIAH DRIVE, LEFT TO DOLOFIYA DRIVE, RIGHT TO IMBATHI WAY, LEFT TO UMKHABA ROAD, RIGHT TO IDOLOFIYA DRIVE, PICK UP AND SET DOWN PASSENGERS, LEFT TO VELABAHLEKE, PICK UP AND SET DOWN PASSENGERS, RIGHT TO UBUKHWEBEZANE ROAD, PICK UP AND SET DOWN PASSENGERS, RIGHT TO UMNUMZANE ROAD, PICK UP AND SET DOWN PASSENGERS LEFT TO IDOLOFIYA ROAD, PICK UP AND SET DOWN PASSENGERS, RIGHT TO R102, LEFT TO PHOENIX HIGHWAY, PICK UP PASSENGERS, LEFT TO ABERDARE DRIVE, RIGHT TO ABERDARE DRIVE, LEFT TO PREMIER PLACE, LEFT TO ABERDARE DRIVE, RIGHT TO PHOENIX HIGHWAY (SPINE ROAD), JOIN HILL HEAD DRIVE INTO WHITE HOUSE TAXI RANK. 12.4 SOUTHGATE TO ROADHOUSE FROM UNOFFICIAL TAXI RANK OPPOSITE WHITE HOUSE SHOPPING CENTRE, INTO R102, RIGHT TO STONEBRIDGE, LEFT TO RISEGATE RIGHT TO RISEGATE, LEFT TO STONEBRIDGE, RIGHT TO PARK MEADE, RIGHT TO GREEN BURRY, LEFT TO TOWER ROAD, LEFT TO CARDINAL ROAD, RIGHT TO STONEBRIDGE DRIVE, LEFT TO ACARA STREET, LEFT TO RED BERRY DRIVE, BECOMES 1ST MAIN STREET. INTO RUSTON STREET. RIGHT TO RED BURRY. LEFT TO ROCKFORD. LEFT TO PHOENIX HIGHWAY, RIGHT TO R102, (CHRIS HANI DRIVE) RIGHT TO MOUNT MORIAH DRIVE, LEFT TO SIMUNYE ROAD, LEFT TO INDEPENDENCE SQUARE, INTO MELA STREET, LEFT TO MT MORIAH DRIVE, LEFT TO DOLOFIYA DRIVE, RIGHT TO IMBATHI WAY, LEFT TO UMKHABA ROAD, RIGHT TO IDOLOFIYA DRIVE, LEFT TO VELABAHLEKE RIGHT TO UBUKHWEBEZANE ROAD, RIGHT TO UMNUMZANE ROAD, LEFT TO DOLOFIYA ROAD, RIGHT TO MOUNT MORIAH DRIVE INTO R102, LEFT TO OLD NORTH COAST ROAD, LEFT TO CHRIS HANI ROAD, RIGHT TO SEACOW LAKE ROAD BECOMING, INANDA ROAD, LEFT TO WILLOW FIELD ROAD, RIGHT TO ASHFIELD ROAD, RIGHT TO PALMFIELD ROAD, RIGHT TO INANDA ROAD, INTO NORTH COAST ROAD, RIGHT TO R102, INTO WHITEHOUSE TAXI RANK 12.5 SOUTHGATE TO PINETOWN FROM UNOFFICIAL TAXI RANK OPPOSITE WHITE HOUSE SHOPPING CENTRE, INTO R102, RIGHT TO STONEBRIDGE, LEFT TO RISEGATE RIGHT TO RISEGATE, LEFT TO STONEBRIDGE, RIGHT TO PARK MEADE, RIGHT TO GREEN BURRY, LEFT TO TOWER ROAD, LEFT TO CARDINAL ROAD, RIGHT TO STONEBRIDGE DRIVE, LEFT TO ACARA STREET, LEFT TO RED BERRY DRIVE, BECOMES 1ST MAIN STREET, INTO RUSTON STREET, RIGHT TO RED BURRY, LEFT TO ROCKFORD, LEFT TO PHOENIX HIGHWAY, RIGHT TO R102, (CHRIS HANI DRIVE) RIGHT TO MOUNT MORIAH DRIVE, LEFT TO SIMUNYE ROAD, LEFT TO INDEPENDENCE SQUARE, INTO MELA STREET, LEFT TO MT MORIAH DRIVE, LEFT TO DOLOFIYA DRIVE, RIGHT TO MOUNT MORIAH DRIVE, RIGHT TO R102, PROCEED TO PROVINCIAL ROAD, INTO DUMISANE MAKHAYE DRIVE, INTO DUNKELMAN ROAD, RIGHT TO SHEPSTONE ROAD, (QASHANA KHUZWAYO ROAD), INTO BEVISS ROAD, RIGHT TO OLD MAIN ROAD, (JOSIAH GUMEDE ROAD), LEFT TO MOODIE STREET, RIGHT TO HILL STREET TAXI RANK AND RETURN ON THE SAME ROUTE TO SOUTHGATE.

			<b>transport</b> Department: Transport Province of KwaZulu-Natal		GAZETTE LGKZNG71-2018-JAN REGION: ALL
1)	Арр	lication N	lumber: APP0042064	2)	Gazette Number: LGKZNG71-2018-JAN
3)	ID N		S COFU 65715082 SOUTHGATE TAXI ASSOCIATION	4)	Applicant Address: 96 RISEGATE DRIVE SOUTHGATE PHOENIX 4068
5)			nce Holder: NOT APPLICABLE APPLICABLE	6)	Existing Licence Holder Address: NOT APPLICABLE
7)	Туре	e of appli	cation: ADD AUTHORISATIONS/ROUTES	8)	Operating Licence Number: LKNKZN0151422
9)	Vehi	icle Type	: NOT AVAILABLE	10)	1 X 15 (SEATED) + 0 (STANDING)
11)			ATER NORTH		
	2.1 SOUTHGATE TO GLEN ANIL FROM UNOFFICIAL TAXI RANK OPPOSITE WHITE HOUSE SHOPPING CENTRE, INTO R102, RIGHT TO STONEBRIDGE, LEFT TO RISEGATE RIGHT TO RISEGATE, LEFT TO STONEBRIDGE, RIGHT TO PARK MEADE, RIGHT TO GREEN BURRY, LEFT TO TOWER ROAD, LEFT TO CARDINAL ROAD, RIGHT TO STONEBRIDGE DRIVE, LEFT TO ACARA STREET LEFT TO RED BERRY DRIVE, BECOMES 1ST MAIN STREET, INTO RUSTON STREET, RIGHT TO RED BURRY, LEFT TO ROCKFORD, LEFT TO PHOENIX HIGHWAY, RIGHT TO R102, (CHRIS HANI DRIVE) RIGHT TO MOUNT MORIAH DRIVE, LEFT TO SIMUNYE ROAD, LEFT TO INDEPENDENCE SQUARE, INTO MELA STREET, LEFT TO MOUNT MORIAH DRIVE, LEFT TO DOLOFIYA DRIVE, RIGHT TO IMBATHI WAY, LEFT TO UMKHABA ROAD, RIGHT TO LDOLOFIYA DRIVE, LEFT TO VELABAHLEKE, RIGHT TO UBUKHWEBEZANE, RIGHT TO UMNUMZANE, LEFT TO DOLOFIYA ROAD, RIGHT TO MOUNT MORIAH DRIVE INTO R102, RIGHT TO CHRIS HANI ROAD (OLD NORTH COAST ROAD), PICK UP AND SET DOWN PASSENGERS, RETURN ON OLD NORTH COAST ROAD INTO R102 TO UNOFFICIAL TAXI RANK OPPOSITE WHITEHOUSE SHOPPING CENTRE.				
12.2	<ul> <li>SOUTHGATE TO KWAMASHU STATION FROM UNOFFICIAL TAXI RANK OPPOSITE WHITE HOUSE SHOPPING CENTRE, INTO R102, RIGHT TO STONEBRIDGE, LEFT TO RISEGATE RIGHT TO RISEGATE, LEFT TO STONEBRIDGE, RIGHT TO PARK MEADE, RIGHT TO GREEN BURRY, LEFT TO TOWER ROAD, LEFT TO CARDINAL ROAD, RIGHT TO STONEBRIDGE DRIVE, LEFT TO ACARA STREET LEFT TO RED BERRY DRIVE, BECOMES 1ST MAIN STREET, INTO RUSTON STREET, RIGHT TO RED BURRY, LEFT TO ROCKFORD, LEFT TO PHOENIX HIGHWAY, RIGHT TO R102, (CHRIS HANI DRIVE) RIGHT TO MOUNT MORIAH DRIVE, LEFT TO SIMUNYE ROAD, LEFT TO INDEPENDENCE SQUARE, INTO MELA STREET, LEFT TO MOUNT MORIAH DRIVE, LEFT TO DOLOFIYA DRIVE, RIGHT TO IBMATHI WAY, LEFT TO UMKHABA ROAD, RIGHT TO IDOLOFIYA DRIVE, LEFT TO VELABAHLEKE, RIGHT TO UBUKHWEBEZANE, RIGHT TO UMNUMZANE, LEFT TO DOLOFIYA DRIVE, LEFT TO VELABAHLEKE, RIGHT TO UBUKHWEBEZANE, RIGHT TO UMNUMZANE, LEFT TO DOLOFIYA ROAD, RIGHT TO MOUNT MORIAH DRIVE RIGHT TO MOUNT MORIAH DRIVE, INTO R102, RIGHT TO CHRIS HANI ROAD (OLD NORTH COAST ROAD), TO M25, CURNICK NDLOVU, LEFT TO MALANDELA ROAD, INTO KWAMASHU STATION TAXI RANK AND RETURN ON THE SAME ROUTE.</li> <li>ALTERNATIVE ROUTE FROM CHRIS HANI ROAD (R102, INTO PROVINCIAL ROAD, BECOMING DUMISANE MAKHAYE ROAD, RIGHT TO QUEEN NANDI DRIVE, LEFT TO MALANDELA ROAD, INTO KWAMASHU STATION AND RETURN ON THE SAME ROUTE TO WHITEHOUSE TAXI RANK IN SOUTHGATE ON THE SAME ROUTE.</li> </ul>				



transport

Department: Transport **Province of KwaZulu-Natal**  **GAZETTE** LGKZNG71-2018-JAN REGION: ALL

12.3 SOUTHGATE TO INDUSTRIAL PARK FROM UNOFFICIAL TAXI RANK OPPOSITE WHITE HOUSE SHOPPING CENTRE, INTO R102, RIGHT TO STONEBRIDGE, LEFT TO RISEGATE RIGHT TO RISEGATE, LEFT TO STONEBRIDGE, RIGHT TO PARK MEADE, RIGHT TO GREEN BURRY, LEFT TO TOWER ROAD, LEFT TO CARDINAL ROAD, RIGHT TO STONEBRIDGE DRIVE, LEFT TO ACARA STREET, LEFT TO RED BERRY DRIVE, BECOMES 1ST MAIN STREET, INTO RUSTON STREET, RIGHT TO RED BURRY, LEFT TO ROCKFORD, LEFT TO PHOENIX HIGHWAY, RIGHT TO R102, (CHRIS HANI DRIVE) RIGHT TO MOUNT MORIAH DRIVE, LEFT TO SIMUNYE ROAD, LEFT TO INDEPENDENCE SQUARE, INTO MELA STREET, LEFT TO MT MORIAH DRIVE, LEFT TO DOLOFIYA DRIVE, RIGHT TO IMBATHI WAY, LEFT TO UMKHABA ROAD, RIGHT TO IDOLOFIYA DRIVE, PICK UP AND SET DOWN PASSENGERS, LEFT TO VELABAHLEKE, PICK UP AND SET DOWN PASSENGERS, RIGHT TO UBUKHWEBEZANE ROAD, PICK UP AND SET DOWN PASSENGERS, RIGHT TO UMNUMZANE ROAD, PICK UP AND SET DOWN PASSENGERS LEFT TO IDOLOFIYA ROAD, PICK UP AND SET DOWN PASSENGERS, RIGHT TO R102, LEFT TO PHOENIX HIGHWAY, PICK UP PASSENGERS, LEFT TO ABERDARE DRIVE, RIGHT TO ABERDARE DRIVE, LEFT TO PREMIER PLACE, LEFT TO ABERDARE DRIVE, RIGHT TO PHOENIX HIGHWAY (SPINE ROAD), JOIN HILL HEAD DRIVE INTO WHITE HOUSE TAXI RANK. 12.4 SOUTHGATE TO ROADHOUSE FROM UNOFFICIAL TAXI RANK OPPOSITE WHITE HOUSE SHOPPING CENTRE, INTO R102, RIGHT TO STONEBRIDGE, LEFT TO RISEGATE RIGHT TO RISEGATE, LEFT TO STONEBRIDGE, RIGHT TO PARK MEADE, RIGHT TO GREEN BURRY, LEFT TO TOWER ROAD, LEFT TO CARDINAL ROAD, RIGHT TO STONEBRIDGE DRIVE, LEFT TO ACARA STREET, LEFT TO RED BERRY DRIVE, BECOMES 1ST MAIN STREET. INTO RUSTON STREET. RIGHT TO RED BURRY. LEFT TO ROCKFORD. LEFT TO PHOENIX HIGHWAY, RIGHT TO R102, (CHRIS HANI DRIVE) RIGHT TO MOUNT MORIAH DRIVE, LEFT TO SIMUNYE ROAD, LEFT TO INDEPENDENCE SQUARE, INTO MELA STREET, LEFT TO MT MORIAH DRIVE, LEFT TO DOLOFIYA DRIVE, RIGHT TO IMBATHI WAY, LEFT TO UMKHABA ROAD, RIGHT TO IDOLOFIYA DRIVE, LEFT TO VELABAHLEKE RIGHT TO UBUKHWEBEZANE ROAD, RIGHT TO UMNUMZANE ROAD, LEFT TO DOLOFIYA ROAD, RIGHT TO MOUNT MORIAH DRIVE INTO R102, LEFT TO OLD NORTH COAST ROAD, LEFT TO CHRIS HANI ROAD, RIGHT TO SEACOW LAKE ROAD BECOMING, INANDA ROAD, LEFT TO WILLOW FIELD ROAD, RIGHT TO ASHFIELD ROAD, RIGHT TO PALMFIELD ROAD, RIGHT TO INANDA ROAD, INTO NORTH COAST ROAD, RIGHT TO R102, INTO WHITEHOUSE TAXI RANK 12.5 SOUTHGATE TO PINETOWN FROM UNOFFICIAL TAXI RANK OPPOSITE WHITE HOUSE SHOPPING CENTRE, INTO R102, RIGHT TO STONEBRIDGE, LEFT TO RISEGATE RIGHT TO RISEGATE, LEFT TO STONEBRIDGE, RIGHT TO PARK MEADE, RIGHT TO GREEN BURRY, LEFT TO TOWER ROAD, LEFT TO CARDINAL ROAD, RIGHT TO STONEBRIDGE DRIVE, LEFT TO ACARA STREET, LEFT TO RED BERRY DRIVE, BECOMES 1ST MAIN STREET, INTO RUSTON STREET, RIGHT TO RED BURRY, LEFT TO ROCKFORD, LEFT TO PHOENIX HIGHWAY, RIGHT TO R102, (CHRIS HANI DRIVE) RIGHT TO MOUNT MORIAH DRIVE, LEFT TO SIMUNYE ROAD, LEFT TO INDEPENDENCE SQUARE, INTO MELA STREET, LEFT TO MT MORIAH DRIVE, LEFT TO DOLOFIYA DRIVE, RIGHT TO MOUNT MORIAH DRIVE, RIGHT TO R102, PROCEED TO PROVINCIAL ROAD, INTO DUMISANE MAKHAYE DRIVE, INTO DUNKELMAN ROAD, RIGHT TO SHEPSTONE ROAD, (QASHANA KHUZWAYO ROAD), INTO BEVISS ROAD, RIGHT TO OLD MAIN ROAD, (JOSIAH GUMEDE ROAD), LEFT TO MOODIE STREET, RIGHT TO HILL STREET TAXI RANK AND RETURN ON THE SAME ROUTE TO SOUTHGATE.

		<b>transport</b> Department: Transport Province of KwaZulu-Natal		<b>GAZETTE</b> LGKZNG71-2018-JAN REGION: ALL	
1)	Application I	Number: APP0046728	2)	Gazette Number: LGKZNG71-2018-JAN	
3)	Applicant: C ID NO. 65072 Association: ASSOCIATIC	285703086 OSIZWENI UTRECHT B.TAXI	4)	Applicant Address: PO BOX 7785 NEWCASTLE KWA-ZULU NATAL 2940	
5)	Existing Lice ID NO. NOT /	ence Holder: NOT APPLICABLE APPLICABLE	6)	Existing Licence Holder Address: NOT APPLICABLE	
7)	Type of appl	ication: ADD AUTHORISATIONS/ROUTES	8)	Operating Licence Number: LGKZN0103000252	
9)	Vehicle Type	: MINIBUS	10)	1 X 21 (SEATED) + 0 (STANDING)	
11)	Region: AMA	JUBA			
12.1	From Osiz called Nin	Osizweni to Newcastle Mall From Osizweni Taxi Rank pick up passengers at Obi Street, left to P483, pick up passengers reach the place called Nine Miles, pick up passengers, pass Madadeni Intersection, left to N11, pick and drop up passengers, right to Allen Street, left to Newcastle Mall and return on the same route.			

			<b>transport</b> Department: Transport Province of KwaZulu-Natal		<b>GAZETTE</b> LGKZNG71-2018-JAN REGION: ALL
1)	Ар	plication N	lumber: APP0046732	2)	Gazette Number: LGKZNG71-2018-JAN
3)	ID As	NO. 65072	OSIZWENI UTRECHT B.TAXI	4)	Applicant Address: PO BOX 7785 NEWCASTLE KWA-ZULU NATAL 2940
5)			nce Holder: NOT APPLICABLE APPLICABLE	6)	Existing Licence Holder Address: NOT APPLICABLE
7)	Ту	pe of appli	cation: ADD AUTHORISATIONS/ROUTES	8)	<b>Operating Licence Number:</b> LGKZN0103000227
9)	Ve	hicle Type	: MINIBUS	10)	1 X 13 (SEATED) + 0 (STANDING)
11)	Region: AMAJUBA				
12.1		Osizweni to Newcastle Mall From Osizweni Taxi Rank pick up passengers at Obi Street, left to P483, pick up passengers reach the place called Nine Miles, pick up passengers, pass Madadeni Intersection, left to N11, pick and drop up passengers, right to Allen Street, left to Newcastle Mall and return on the same route.			

		<b>transport</b> Department: Transport <b>Province of KwaZulu-Natal</b>		<b>GAZETTE</b> LGKZNG71-2018-JAN REGION: ALL
1)	Application	Number: APP0046735	2)	Gazette Number: LGKZNG71-2018-JAN
3)	Applicant: L ID NO. 59013 Association ASSOCIATIO	305627089 : OSIZWENI UTRECHT B.TAXI	4)	Applicant Address: P O BOX 2587 NEWCASTLE NEWCASTLE KWA-ZULU NATAL 2940
5)		ence Holder: NOT APPLICABLE APPLICABLE	6)	Existing Licence Holder Address: NOT APPLICABLE
7)	Type of app	lication: ADD AUTHORISATIONS/ROUTES	8)	<b>Operating Licence Number:</b> LGKZN0103000173
9)	Vehicle Type	e: MINIBUS	10)	1 X 15 (SEATED) + 0 (STANDING)
11)	Region: AM	AJUBA		
12.1				

			<b>transport</b> Department: Transport Province of KwaZulu-Natal		GAZETTE LGKZNG71-2018-JAN REGION: ALL
1)	Ар	plication N	lumber: APP0047062	2)	Gazette Number: LGKZNG71-2018-JAN
3)	ID As⊧	<b>NO</b> . 50111	OSIZWENI UTRECHT B.TAXI	4)	Applicant Address: P O BOX 141938 MADADENI KWAZULU-NATAL 2951
5)			nce Holder: NOT APPLICABLE APPLICABLE	6)	Existing Licence Holder Address: NOT APPLICABLE
7)	Ту	pe of appli	cation: ADD AUTHORISATIONS/ROUTES	8)	<b>Operating Licence Number:</b> LGKZN0103000374
9)	Ve	hicle Type	: MINIBUS	10)	1 X 15 (SEATED) + 0 (STANDING)
11)	Re	Region: AMAJUBA			
12.1		Osizweni to Newcastle Mall From Osizweni Taxi Rank pick up passengers at Obi Street, left to P483, pick up passengers reach the place called Nine Miles, pick up passengers, pass Madadeni Intersection, left to N11, pick and drop up passengers, right to Allen Street, left to Newcastle Mall and return on the same route.			

		<b>transport</b> Department: Transport Province of KwaZulu-Natal		<b>GAZETTE</b> LGKZNG71-2018-JAN REGION: ALL
1)	Application I	Number: APP0047234	2)	Gazette Number: LGKZNG71-2018-JAN
3)	Applicant: M ID NO. 63070 Association: ASSOCIATIO	175357080 OSIZWENI UTRECHT B.TAXI	4)	Applicant Address: P.O BOX 51466 OSIZWENI NEWCASTLE KWAZULU- NATAL 2952
5)	Existing Lice ID NO. NOT A	ence Holder: NOT APPLICABLE APPLICABLE	6)	Existing Licence Holder Address: NOT APPLICABLE
7)	Type of appl	ication: ADD AUTHORISATIONS/ROUTES	8)	<b>Operating Licence Number:</b> LGKZN0103000039
9)	Vehicle Type	: MINIBUS	10)	1 X 15 (SEATED) + 0 (STANDING)
11)	Region: AMA	JUBA		
12.1				

			<b>transport</b> Department: Transport Province of KwaZulu-Natal		GAZETTE LGKZNG71-2018-JAN REGION: ALL
1)	Applica	tion M	lumber: APP0047236	2)	Gazette Number: LGKZNG71-2018-JAN
3)	ID NO. S	55031 ation:	R KUBHEKA 05636086 OSIZWENI UTRECHT B.TAXI N	4)	Applicant Address: P O BOX 51244 OSIZWENI NEWCASTLE
					2952
5)			nce Holder: NOT APPLICABLE APPLICABLE	6)	Existing Licence Holder Address: NOT APPLICABLE
7)	Type of	appli	cation: ADD AUTHORISATIONS/ROUTES	8)	<b>Operating Licence Number:</b> LGKZN0103000353
9)	Vehicle	Туре	: MINIBUS	10)	1 X 15 (SEATED) + 0 (STANDING)
11)	Region: AMAJUBA				
12.1	From	Osizweni to Newcastle Mall From Osizweni Taxi Rank pick up passengers at Obi Street, left to P483, pick up passengers reach the place called Nine Miles, pick up passengers, pass Madadeni Intersection, left to N11, pick and drop up passengers, right to Allen Street, left to Newcastle Mall and return on the same route.			

		<b>transport</b> Department: Transport Province of KwaZulu-Natal		<b>GAZETTE</b> LGKZNG71-2018-JAN REGION: ALL
1)	Application I	Number: APP0047272	2)	Gazette Number: LGKZNG71-2018-JAN
3)	Applicant: B ID NO. 51091 Association: ASSOCIATIC	25231088 OSIZWENI UTRECHT B.TAXI	4)	Applicant Address: P O BOX 13061 OSIZWENI KWAZULU-NATAL 2952
5)	Existing Lice ID NO. NOT /	ence Holder: NOT APPLICABLE APPLICABLE	6)	Existing Licence Holder Address: NOT APPLICABLE
7)	Type of appl	ication: ADD AUTHORISATIONS/ROUTES	8)	<b>Operating Licence Number:</b> LGKZN0103000375
9)	Vehicle Type	: MINIBUS	10)	1 X 15 (SEATED) + 0 (STANDING)
11)	Region: AMA	JUBA		
12.1	Osizweni to Newcastle Mall From Osizweni Taxi Rank pick up passengers at Obi Street, left to P483, pick up passengers reach the place called Nine Miles, pick up passengers, pass Madadeni Intersection, left to N11, pick and drop up passengers, right to Allen Street, left to Newcastle Mall and return on the same route.			

	<b>transport</b> Department:         Transport         Province of KwaZulu-Natal		<b>GAZETTE</b> LGKZNG71-2018-JAN REGION: ALL	
1)	Application Number: APP0047379	2)	Gazette Number: LGKZNG71-2018-JAN	
3)	Applicant: T.D KHUMALO ID NO. 7309195436082 Association: OSIZWENI UTRECHT B.TAXI ASSOCIATION	4)	Applicant Address: P.O. BOX 1840 MADADENI NEWCASTLE KWA-ZULU NATAL 2951	
5)	Existing Licence Holder: NOT APPLICABLE ID NO. NOT APPLICABLE	6)	Existing Licence Holder Address: NOT APPLICABLE	
7)	Type of application: ADD AUTHORISATIONS/ROUTES	8)	<b>Operating Licence Number:</b> LGKZN0103000265	
9)	Vehicle Type: MINIBUS	10)	1 X 14 (SEATED) + 0 (STANDING)	
11)	Region: AMAJUBA			
12.1				

		<b>transport</b> Department: Transport Province of KwaZulu-Natal		<b>GAZETTE</b> LGKZNG71-2018-JAN REGION: ALL
1)	Application I	Number: APP0047777	2)	Gazette Number: LGKZNG71-2018-JAN
3)	ID NO. 63080	OSIZWENI UTRECHT B.TAXI	4)	Applicant Address: P O BOX 954 NEWCASTLE KWAZULU- NATAL
				2940
5)	•	ence Holder: NOT APPLICABLE APPLICABLE	6)	Existing Licence Holder Address: NOT APPLICABLE
7)	Type of appl	ication: ADD AUTHORISATIONS/ROUTES	8)	<b>Operating Licence Number:</b> LGKZN0103000231
9)	Vehicle Type	e: MINIBUS	10)	1 X 22 (SEATED) + 0 (STANDING)
11)	Region: AMA	AJUBA		
12.1	From Osiz called Nin		Interse	ft to P483, pick up passengers reach the place ction, left to N11, pick and drop up passengers, right oute.

	transport         Department:         Transport         Province of KwaZulu-Natal		<b>GAZETTE</b> LGKZNG71-2018-JAN REGION: ALL	
1)	Application Number: APP0047779	2)	Gazette Number: LGKZNG71-2018-JAN	
3)	Applicant: PN MAGUDULELA ID NO. 6308030526082 Association: OSIZWENI UTRECHT B.TAXI ASSOCIATION	4)	Applicant Address: P O BOX 954 NEWCASTLE KWAZULU- NATAL	
			2940	
5)	Existing Licence Holder: NOT APPLICABLE ID NO. NOT APPLICABLE	6)	Existing Licence Holder Address: NOT APPLICABLE	
7)	Type of application: ADD AUTHORISATIONS/ROUTES	8)	<b>Operating Licence Number:</b> LGKZN0103000013	
9)	Vehicle Type: MINIBUS	10)	1 X 15 (SEATED) + 0 (STANDING)	
11)	I) Region: AMAJUBA			
12.1	<ul> <li>Osizweni to Newcastle Mall</li> <li>From Osizweni Taxi Rank pick up passengers at Obi Street, left to P483, pick up passengers reach the place called Nine Miles, pick up passengers, pass Madadeni Intersection, left to N11, pick and drop up passengers, right to Allen Street, left to Newcastle Mall and return on the same route.</li> </ul>			

		<b>transport</b> Department: Transport Province of KwaZulu-Natal		<b>GAZETTE</b> LGKZNG71-2018-JAN REGION: ALL
1)	Application I	Number: APP0048036	2)	Gazette Number: LGKZNG71-2018-JAN
3)	Applicant: U ID NO. 57071 Association: ASSOCIATIC	00265086 OSIZWENI UTRECHT B.TAXI	4)	Applicant Address: P O BOX 51724 OSIZWENI KWAZULU-NATAL 2952
5)	Existing Lice ID NO. NOT /	ence Holder: NOT APPLICABLE APPLICABLE	6)	Existing Licence Holder Address: NOT APPLICABLE
7)	Type of appl	ication: ADD AUTHORISATIONS/ROUTES	8)	<b>Operating Licence Number:</b> LGKZN0103000185
9)	Vehicle Type	: MINIBUS	10)	1 X 15 (SEATED) + 0 (STANDING)
11)	Region: AMA	JUBA		
12.1				

	<b>transport</b> Department:         Transport         Province of KwaZulu-Natal		<b>GAZETTE</b> LGKZNG71-2018-JAN REGION: ALL	
1)	Application Number: APP0048146	2)	Gazette Number: LGKZNG71-2018-JAN	
3)	Applicant: MC NTULI ID NO. 5104035599088 Association: OSIZWENI UTRECHT B.TAXI ASSOCIATION	4)	Applicant Address: P O BOX 60390 INQAYIZIVELE NEWCASTLE	
			2951	
5)	Existing Licence Holder: NOT APPLICABLE ID NO. NOT APPLICABLE	6)	Existing Licence Holder Address: NOT APPLICABLE	
7)	Type of application: ADD AUTHORISATIONS/ROUTES	8)	<b>Operating Licence Number:</b> LGKZN0103000203	
9)	Vehicle Type: MINIBUS	10)	1 X 15 (SEATED) + 0 (STANDING)	
11)	I) Region: AMAJUBA			
12.1				

		<b>transport</b> Department: Transport Province of KwaZulu-Natal		<b>GAZETTE</b> LGKZNG71-2018-JAN REGION: ALL	
1)	Application I	Number: APP0049119	2)	Gazette Number: LGKZNG71-2018-JAN	
3)	Applicant: C ID NO. 65072 Association: ASSOCIATIC	285703086 OSIZWENI UTRECHT B.TAXI	4)	Applicant Address: PO BOX 7785 NEWCASTLE KWA-ZULU NATAL 2940	
5)	Existing Lice ID NO. NOT /	ence Holder: NOT APPLICABLE APPLICABLE	6)	Existing Licence Holder Address: NOT APPLICABLE	
7)	Type of appl	ication: ADD AUTHORISATIONS/ROUTES	8)	<b>Operating Licence Number:</b> LGKZN0103000470	
9)	Vehicle Type	: MINIBUS	10)	1 X 15 (SEATED) + 0 (STANDING)	
11)	Region: AMA	JUBA			
12.1	From Osiz called Nin	Osizweni to Newcastle Mall From Osizweni Taxi Rank pick up passengers at Obi Street, left to P483, pick up passengers reach the place called Nine Miles, pick up passengers, pass Madadeni Intersection, left to N11, pick and drop up passengers, right to Allen Street, left to Newcastle Mall and return on the same route.			

	<b>transport</b> Department:         Transport         Province of KwaZulu-Natal		<b>GAZETTE</b> LGKZNG71-2018-JAN REGION: ALL
1)	Application Number: APP0049203	2)	Gazette Number: LGKZNG71-2018-JAN
3)	Applicant: RG SIBISI ID NO. 6703180255088 Association: OSIZWENI UTRECHT B.TAXI ASSOCIATION	4)	Applicant Address: PO BOX 1274 NEWCASTLE KWA ZULU NATAL
			2940
5)	Existing Licence Holder: NOT APPLICABLE ID NO. NOT APPLICABLE	6)	Existing Licence Holder Address: NOT APPLICABLE
7)	Type of application: ADD AUTHORISATIONS/ROUTES	8)	<b>Operating Licence Number:</b> LGKZN0103000012
9)	Vehicle Type: MINIBUS	10)	1 X 13 (SEATED) + 0 (STANDING)
11)	Region: AMAJUBA		
12.1	Osizweni to Newcastle Mall From Osizweni Taxi Rank pick up passengers at Obi Street, left to P483, pick up passengers reach the place called Nine Miles, pick up passengers, pass Madadeni Intersection, left to N11, pick and drop up passengers, right to Allen Street, left to Newcastle Mall and return on the same route.		

	<b>transport</b> Department:         Transport         Province of KwaZulu-Natal		<b>GAZETTE</b> LGKZNG71-2018-JAN REGION: ALL	
1)	Application Number: APP0048881	2)	Gazette Number: LGKZNG71-2018-JAN	
3)	Applicant: BJ MAZIBUKO ID NO. 5102125407089 Association: OSIZWENI UTRECHT B.TAXI ASSOCIATION	4)	Applicant Address: P O BOX 5795 NEWCASTLE	
			2940	
5)	Existing Licence Holder: NOT APPLICABLE ID NO. NOT APPLICABLE	6)	Existing Licence Holder Address: NOT APPLICABLE	
7)	Type of application: ADD AUTHORISATIONS/ROUTE	ES 8)	<b>Operating Licence Number:</b> LGKZN0103000435	
9)	Vehicle Type: MINIBUS	10)	1 X 13 (SEATED) + 0 (STANDING)	
11)	Region: AMAJUBA			
12.1	Osizweni to Newcastle Mall From Osizweni Taxi Rank pick up passengers at Obi Street, left to P483, pick up passengers reach the place called Nine Miles, pick up passengers, pass Madadeni Intersection, left to N11, pick and drop up passengers, right to Allen Street, left to Newcastle Mall and return on the same route.			

			<b>transport</b> Department: Transport Province of KwaZulu-Natal		<b>GAZETTE</b> LGKZNG71-2018-JAN REGION: ALL
1)	Ар	plication N	lumber: APP0049288	2)	Gazette Number: LGKZNG71-2018-JAN
3)	ID As	<b>NO</b> . 66051	OSIZWENI UTRECHT B.TAXI	4)	Applicant Address: P O BOX 70065 OSIZWENI KWAZULU-NATAL 2952
5)			nce Holder: NOT APPLICABLE APPLICABLE	6)	Existing Licence Holder Address: NOT APPLICABLE
7)	Ту	pe of appli	cation: ADD AUTHORISATIONS/ROUTES	8)	<b>Operating Licence Number:</b> LGKZN0103000042
9)	Ve	hicle Type	: MINIBUS	10)	1 X 15 (SEATED) + 0 (STANDING)
11)	Re	gion: AMA	JUBA		
12.1		Osizweni to Newcastle Mall From Osizweni Taxi Rank pick up passengers at Obi Street, left to P483, pick up passengers reach the place called Nine Miles, pick up passengers, pass Madadeni Intersection, left to N11, pick and drop up passengers, right to Allen Street, left to Newcastle Mall and return on the same route.			

		transport         Department:         Transport         Province of KwaZulu-Natal		<b>GAZETTE</b> LGKZNG71-2018-JAN REGION: ALL
1)	Application	Number: APP0049366	2)	Gazette Number: LGKZNG71-2018-JAN
3)	ID NO. 6412	TL VILAKAZI 2075480088 n: OSIZWENI UTRECHT B.TAXI ON	4)	Applicant Address: P.O BOX 50007 OSIZWENI NEWCASTLE
				2952
5)		cence Holder: NOT APPLICABLE APPLICABLE	6)	Existing Licence Holder Address: NOT APPLICABLE
7)	Type of ap	blication: ADD AUTHORISATIONS/ROUTES	8)	<b>Operating Licence Number:</b> LGKZN0103000174
9)	Vehicle Typ	be: MINIBUS	10)	1 X 15 (SEATED) + 0 (STANDING)
11)	Region: AMAJUBA			
12.1	From Os called N	Osizweni to Newcastle Mall From Osizweni Taxi Rank pick up passengers at Obi Street, left to P483, pick up passengers reach the place called Nine Miles, pick up passengers, pass Madadeni Intersection, left to N11, pick and drop up passengers, right to Allen Street, left to Newcastle Mall and return on the same route.		

			<b>transport</b> Department: Transport Province of KwaZulu-Natal		<b>GAZETTE</b> LGKZNG71-2018-JAN REGION: ALL
1)	Applic	ation N	lumber: APP0049454	2)	Gazette Number: LGKZNG71-2018-JAN
3)	ID NO. Assoc	. 62060	9 MATHONSI 10840087 OSIZWENI UTRECHT B.TAXI N	4)	Applicant Address: PO BOX 2951 MADADENI KWA-ZULU NATAL 2951
5)			nce Holder: NOT APPLICABLE PPLICABLE	6)	Existing Licence Holder Address: NOT APPLICABLE
7)	Туре с	of appli	cation: ADD AUTHORISATIONS/ROUTES	8)	<b>Operating Licence Number:</b> LGKZN0103000040
9)	Vehicl	е Туре	MINIBUS	10)	1 X 15 (SEATED) + 0 (STANDING)
11)	Region: AMAJUBA				
12.1	Fro call	Osizweni to Newcastle Mall From Osizweni Taxi Rank pick up passengers at Obi Street, left to P483, pick up passengers reach the place called Nine Miles, pick up passengers, pass Madadeni Intersection, left to N11, pick and drop up passengers, right to Allen Street, left to Newcastle Mall and return on the same route.			

		<b>transport</b> Department:         Transport         Province of KwaZulu-Natal		<b>GAZETTE</b> LGKZNG71-2018-JAN REGION: ALL	
1)	Арр	lication Number: APP0049905	2)	Gazette Number: LGKZNG71-2018-JAN	
3)	ID N Ass	Dicant: TU THWALA IO. 6406235611087 Iociation: OSIZWENI UTRECHT B.TAXI SOCIATION	4)	Applicant Address: P O BOX 16331 NEWCASTLE KWAZULU-NATAL	
				2940	
5)		sting Licence Holder: NOT APPLICABLE IO. NOT APPLICABLE	6)	Existing Licence Holder Address: NOT APPLICABLE	
7)	Тур	e of application: ADD AUTHORISATIONS/ROUTES	8)	<b>Operating Licence Number:</b> LGKZN0103000477	
9)	Veh	icle Type: MINIBUS	10)	1 X 15 (SEATED) + 0 (STANDING)	
11)	Reg	ion: AMAJUBA			
12.1	F	Osizweni to Newcastle Mall From Osizweni Taxi Rank pick up passengers at Obi Street, left to P483, pick up passengers reach the place called Nine Miles, pick up passengers, pass Madadeni Intersection, left to N11, pick and drop up passengers, right to Allen Street, left to Newcastle Mall and return on the same route.			

			<b>transport</b> Department: Transport Province of KwaZulu-Natal		<b>GAZETTE</b> LGKZNG71-2018-JAN REGION: ALL
1)	Ар	plication N	lumber: APP0050591	2)	Gazette Number: LGKZNG71-2018-JAN
3)	ID As	NO. 72030	OSIZWENI UTRECHT B.TAXI	4)	Applicant Address: P. O. BOX 50137 OSIZWENI KWAZULU-NATAL 2952
5)			nce Holder: NOT APPLICABLE APPLICABLE	6)	Existing Licence Holder Address: NOT APPLICABLE
7)	Ту	pe of appli	cation: ADD AUTHORISATIONS/ROUTES	8)	<b>Operating Licence Number:</b> LGKZN0103000326
9)	Ve	hicle Type	: MIDIBUS	10)	1 X 21 (SEATED) + 0 (STANDING)
11)	) Region: AMAJUBA				
12.1		Osizweni to Newcastle Mall From Osizweni Taxi Rank pick up passengers at Obi Street, left to P483, pick up passengers reach the place called Nine Miles, pick up passengers, pass Madadeni Intersection, left to N11, pick and drop up passengers, right to Allen Street, left to Newcastle Mall and return on the same route.			

		<b>transport</b> Department: Transport Province of KwaZulu-Natal		<b>GAZETTE</b> LGKZNG71-2018-JAN REGION: ALL	
1)	Application	Number: APP0081243	2)	Gazette Number: LGKZNG71-2018-JAN	
3)	Applicant: JI ID NO. 54111 Association: ASSOCIATIC	05331080 OSIZWENI UTRECHT B.TAXI	4)	Applicant Address: P O BOX 51472 OSIZWENI KWAZULU- NATAL	
				2952	
5)	Existing Lice ID NO. NOT	ence Holder: NOT APPLICABLE APPLICABLE	6)	Existing Licence Holder Address: NOT APPLICABLE	
7)	Type of appl	ication: ADD AUTHORISATIONS/ROUTES	8)	<b>Operating Licence Number:</b> LGKZN0103000493	
9)	Vehicle Type	: MINIBUS	10)	1 X 15 (SEATED) + 0 (STANDING)	
11)	Region: AMA	JUBA			
12.1	From Osiz called Nin	Osizweni to Newcastle Mall From Osizweni Taxi Rank pick up passengers at Obi Street, left to P483, pick up passengers reach the place called Nine Miles, pick up passengers, pass Madadeni Intersection, left to N11, pick and drop up passengers, right to Allen Street, left to Newcastle Mall and return on the same route.			

		<b>transport</b> Department: Transport <b>Province of KwaZulu-Natal</b>		GAZETTE LGKZNG71-2018-JAN REGION: ALL
1)	Application	Number: APP0081501	2)	Gazette Number: LGKZNG71-2018-JAN
3)	Applicant: J ID NO. 62070 Association:		4)	Applicant Address: PO BOX95501 INANDA 4310
5)		ence Holder: NOT APPLICABLE APPLICABLE	6)	Existing Licence Holder Address: NOT APPLICABLE
7)	Type of appl	ication: ADD AUTHORISATIONS/ROUTES	8)	<b>Operating Licence Number:</b> LGKZN1403000913
9)	Vehicle Type	e: MINIBUS	10)	1 X 15 (SEATED) + 0 (STANDING)
11)	Region: GRE	EATER NORTH		
	SOUTHGATE TO GLEN ANIL FROM UNOFFICIAL TAXI RANK OPPOSITE WHITE HOUSE SHOPPING CENTRE, INTO R102, RIGHT TO STONEBRIDGE, LEFT TO RISEGATE RIGHT TO RISEGATE, LEFT TO STONEBRIDGE, RIGHT TO PARK MEADE, RIGHT TO GREEN BURRY, LEFT TO TOWER ROAD, LEFT TO CARDINAL ROAD, RIGHT TO STONEBRIDGE DRIVE, LEFT TO ACARA STREET LEFT TO RED BERRY DRIVE, BECOMES 1ST MAIN STREET, INTO RUSTON STREET, RIGHT TO RED BURRY, LEFT TO ROCKFORD, LEFT TO PHOENIX HIGHWAY, RIGHT TO R102, (CHRIS HANI DRIVE) RIGHT TO MOUNT MORIAH DRIVE, LEFT TO SIMUNYE ROAD, LEFT TO INDEPENDENCE SQUARE, INTO MELA STREET, LEFT TO MOUNT MORIAH DRIVE, LEFT TO DOLOFIYA DRIVE, RIGHT TO IMBATHI WAY, LEFT TO UMKHABA ROAD, RIGHT TO LDOLOFIYA DRIVE, LEFT TO VELABAHLEKE, RIGHT TO UBUKHWEBEZANE, RIGHT TO UMNUMZANE, LEFT TO DOLOFIYA ROAD, RIGHT TO MOUNT MORIAH DRIVE INTO R102, RIGHT TO CHRIS HANI ROAD (OLD NORTH COAST ROAD), PICK UP AND SET DOWN PASSENGERS, RETURN ON OLD NORTH COAST ROAD INTO R102 TO UNOFFICIAL TAXI RANK OPPOSITE WHITEHOUSE SHOPPING CENTRE.			
12.2				



transport

Province of KwaZulu-Natal

GAZETTE LGKZNG71-2018-JAN

**REGION: ALL** 

12.3 SOUTHGATE TO INDUSTRIAL PARK

Transport

FROM UNOFFICIAL TAXI RANK OPPOSITE WHITE HOUSE SHOPPING CENTRE, INTO R102, RIGHT TO STONEBRIDGE, LEFT TO RISEGATE RIGHT TO RISEGATE, LEFT TO STONEBRIDGE, RIGHT TO PARK MEADE, RIGHT TO GREEN BURRY, LEFT TO TOWER ROAD, LEFT TO CARDINAL ROAD, RIGHT TO STONEBRIDGE DRIVE, LEFT TO ACARA STREET, LEFT TO RED BERRY DRIVE, BECOMES 1ST MAIN STREET, INTO RUSTON STREET, RIGHT TO RED BURRY, LEFT TO ROCKFORD, LEFT TO PHOENIX HIGHWAY, RIGHT TO R102, (CHRIS HANI DRIVE) RIGHT TO MOUNT MORIAH DRIVE, LEFT TO SIMUNYE ROAD, LEFT TO INDEPENDENCE SQUARE, INTO MELA STREET, LEFT TO MT MORIAH DRIVE, LEFT TO DOLOFIYA DRIVE, RIGHT TO IMBATHI WAY, LEFT TO UMKHABA ROAD, RIGHT TO IDOLOFIYA DRIVE, PICK UP AND SET DOWN PASSENGERS, LEFT TO VELABAHLEKE, PICK UP AND SET DOWN PASSENGERS, RIGHT TO UBUKHWEBEZANE ROAD, PICK UP AND SET DOWN PASSENGERS, RIGHT TO UMNUMZANE ROAD, PICK UP AND SET DOWN PASSENGERS LEFT TO IDOLOFIYA ROAD, PICK UP AND SET DOWN PASSENGERS, RIGHT TO R102, LEFT TO PHOENIX HIGHWAY, PICK UP PASSENGERS, LEFT TO ABERDARE DRIVE, RIGHT TO ABERDARE DRIVE, LEFT TO PREMIER PLACE, LEFT TO ABERDARE DRIVE, RIGHT TO PHOENIX HIGHWAY (SPINE ROAD), JOIN HILL HEAD DRIVE INTO WHITE HOUSE TAXI RANK. 12.4 SOUTHGATE TO ROADHOUSE FROM UNOFFICIAL TAXI RANK OPPOSITE WHITE HOUSE SHOPPING CENTRE, INTO R102, RIGHT TO STONEBRIDGE, LEFT TO RISEGATE RIGHT TO RISEGATE, LEFT TO STONEBRIDGE, RIGHT TO PARK MEADE, RIGHT TO GREEN BURRY, LEFT TO TOWER ROAD, LEFT TO CARDINAL ROAD, RIGHT TO STONEBRIDGE DRIVE, LEFT TO ACARA STREET, LEFT TO RED BERRY DRIVE, BECOMES 1ST MAIN STREET, INTO RUSTON STREET, RIGHT TO RED BURRY, LEFT TO ROCKFORD, LEFT TO PHOENIX HIGHWAY, RIGHT TO R102, (CHRIS HANI DRIVE) RIGHT TO MOUNT MORIAH DRIVE, LEFT TO SIMUNYE ROAD, LEFT TO INDEPENDENCE SQUARE, INTO MELA STREET, LEFT TO MT MORIAH DRIVE, LEFT TO DOLOFIYA DRIVE, RIGHT TO IMBATHI WAY, LEFT TO UMKHABA ROAD, RIGHT TO IDOLOFIYA DRIVE, LEFT TO VELABAHLEKE RIGHT TO UBUKHWEBEZANE ROAD, RIGHT TO UMNUMZANE ROAD, LEFT TO DOLOFIYA ROAD, RIGHT TO MOUNT MORIAH DRIVE INTO R102, LEFT TO OLD NORTH COAST ROAD, LEFT TO CHRIS HANI ROAD, RIGHT TO SEACOW LAKE ROAD BECOMING, INANDA ROAD, LEFT TO WILLOW FIELD ROAD, RIGHT TO ASHFIELD ROAD, RIGHT TO PALMFIELD ROAD, RIGHT TO INANDA ROAD, INTO NORTH COAST ROAD, RIGHT TO R102, INTO WHITEHOUSE TAXI RANK 12.5 SOUTHGATE TO PINETOWN FROM UNOFFICIAL TAXI RANK OPPOSITE WHITE HOUSE SHOPPING CENTRE, INTO R102, RIGHT TO STONEBRIDGE, LEFT TO RISEGATE RIGHT TO RISEGATE, LEFT TO STONEBRIDGE, RIGHT TO PARK MEADE, RIGHT TO GREEN BURRY, LEFT TO TOWER ROAD, LEFT TO CARDINAL ROAD, RIGHT TO STONEBRIDGE DRIVE, LEFT TO ACARA STREET, LEFT TO RED BERRY DRIVE, BECOMES 1ST MAIN STREET, INTO RUSTON STREET, RIGHT TO RED BURRY, LEFT TO ROCKFORD, LEFT TO PHOENIX HIGHWAY, RIGHT TO R102, (CHRIS HANI DRIVE) RIGHT TO MOUNT MORIAH DRIVE, LEFT TO SIMUNYE ROAD, LEFT TO INDEPENDENCE SQUARE, INTO MELA STREET, LEFT TO MT MORIAH DRIVE, LEFT TO DOLOFIYA DRIVE, RIGHT TO MOUNT MORIAH DRIVE, RIGHT TO R102, PROCEED TO PROVINCIAL ROAD, INTO DUMISANE MAKHAYE DRIVE, INTO DUNKELMAN ROAD, RIGHT TO SHEPSTONE ROAD, (QASHANA KHUZWAYO ROAD), INTO BEVISS ROAD, RIGHT TO OLD MAIN ROAD, (JOSIAH GUMEDE ROAD), LEFT TO MOODIE STREET, RIGHT TO HILL STREET TAXI RANK AND RETURN ON THE SAME ROUTE TO SOUTHGATE.

	Dej Tra	ansport partment: nsport vince of KwaZulu-Natal		<b>GAZETTE</b> LGKZNG71-2018-JAN REGION: ALL
1)	Application Num	ber: APP0082051	2)	Gazette Number: LGKZNG71-2018-JAN
3)	Applicant: CP HL ID NO. 540714047 Association: OSI ASSOCIATION		4)	Applicant Address: P.O. BOX 50700 OSIZWENI NEWCASTLE KWA-ZULU NATAL 2952
5)	Existing Licence ID NO. NOT APPL	Holder: NOT APPLICABLE ICABLE	6)	Existing Licence Holder Address: NOT APPLICABLE
7)	Type of application	on: ADD AUTHORISATIONS/ROUTES	8)	<b>Operating Licence Number:</b> LGKZN0103000024
9)	Vehicle Type: MII	NIBUS	10)	1 X 15 (SEATED) + 0 (STANDING)
11)	1) Region: AMAJUBA			
12.1				

		<b>transport</b> Department: Transport Province of KwaZulu-Natal		<b>GAZETTE</b> LGKZNG71-2018-JAN REGION: ALL		
1)	Application I	Number: APP0082049	2)	Gazette Number: LGKZNG71-2018-JAN		
3)	Applicant: M ID NO. 47101 Association: ASSOCIATIC	05552087 OSIZWENI UTRECHT B.TAXI	4)	Applicant Address: P O BOX 621 NEWCASTLE KWAZULU-NATAL 2940		
5)	Existing Lice	ence Holder: NOT APPLICABLE APPLICABLE	6)	Existing Licence Holder Address: NOT APPLICABLE		
7)	Type of appl	ication: ADD AUTHORISATIONS/ROUTES	8)	<b>Operating Licence Number:</b> LGKZN0103000540		
9)	Vehicle Type	: MINIBUS	10)	1 X 15 (SEATED) + 0 (STANDING)		
11)	Region: AMA	JUBA				
12.1	From Osiz called Nin	Osizweni to Newcastle Mall From Osizweni Taxi Rank pick up passengers at Obi Street, left to P483, pick up passengers reach the place called Nine Miles, pick up passengers, pass Madadeni Intersection, left to N11, pick and drop up passengers, right to Allen Street, left to Newcastle Mall and return on the same route.				

	transport Department: Transport Province of	Ort KwaZulu-Natal		<b>GAZETTE</b> LGKZNG71-2018-JAN REGION: ALL
1)	Application Number: APP	082052	2)	Gazette Number: LGKZNG71-2018-JAN
3)	Applicant: CP HLATSHWA ID NO. 5407140417082 Association: OSIZWENI U ASSOCIATION		4)	Applicant Address: P.O. BOX 50700 OSIZWENI NEWCASTLE KWA-ZULU NATAL 2952
5)	Existing Licence Holder: N ID NO. NOT APPLICABLE	IOT APPLICABLE	6)	Existing Licence Holder Address: NOT APPLICABLE
7)	Type of application: ADD /	AUTHORISATIONS/ROUTES	8)	<b>Operating Licence Number:</b> LGKZN0103000257
9)	Vehicle Type: MINIBUS		10)	1 X 15 (SEATED) + 0 (STANDING)
11)	1) Region: AMAJUBA			
12.1				

		<b>transport</b> Department: Transport Province of KwaZulu-Natal		<b>GAZETTE</b> LGKZNG71-2018-JAN REGION: ALL	
1)	Application I	Number: APP0083187	2)	Gazette Number: LGKZNG71-2018-JAN	
3)	Applicant: JI ID NO. 58060 Association: ASSOCIATIC	067174081 OSIZWENI UTRECHT B.TAXI	4)	Applicant Address: P O BOX 51654 OSIZWENI KWAZULU-NATAL 2952	
5)		ence Holder: NOT APPLICABLE APPLICABLE	6)	Existing Licence Holder Address: NOT APPLICABLE	
7)	Type of appl	ication: ADD AUTHORISATIONS/ROUTES	8)	<b>Operating Licence Number:</b> LGKZN0103000455	
9)	Vehicle Type	: MINIBUS	10)	1 X 14 (SEATED) + 0 (STANDING)	
11)	Region: AMA	JUBA			
12.1	From Osiz called Nin				

			<b>transport</b> Department: Transport Province of KwaZulu-Natal		<b>GAZETTE</b> LGKZNG71-2018-JAN REGION: ALL		
1)	Ар	plication N	lumber: APP0083304	2)	Gazette Number: LGKZNG71-2018-JAN		
3)	ID As	<b>NO</b> . 66051	OSIZWENI UTRECHT B.TAXI	4)	Applicant Address: P O BOX 70065 OSIZWENI KWAZULU-NATAL 2952		
5)			nce Holder: NOT APPLICABLE APPLICABLE	6)	Existing Licence Holder Address: NOT APPLICABLE		
7)	Ту	pe of appli	cation: ADD AUTHORISATIONS/ROUTES	8)	<b>Operating Licence Number:</b> LGKZN0103000268		
9)	Ve	hicle Type	: MINIBUS	10)	1 X 15 (SEATED) + 0 (STANDING)		
11)	Re	gion: AMA	JUBA				
12.1		Osizweni to Newcastle Mall From Osizweni Taxi Rank pick up passengers at Obi Street, left to P483, pick up passengers reach the place called Nine Miles, pick up passengers, pass Madadeni Intersection, left to N11, pick and drop up passengers, right to Allen Street, left to Newcastle Mall and return on the same route.					

		<b>transport</b> Department: Transport Province of KwaZulu-Natal		<b>GAZETTE</b> LGKZNG71-2018-JAN REGION: ALL			
1)	Application I	Number: APP0083306	2)	Gazette Number: LGKZNG71-2018-JAN			
3)	ID NO. 66051	OSIZWENI UTRECHT B.TAXI	4)	Applicant Address: P O BOX 70065 OSIZWENI KWAZULU-NATAL 2952			
5)	Existing Lice ID NO. NOT /	ence Holder: NOT APPLICABLE APPLICABLE	6)	Existing Licence Holder Address: NOT APPLICABLE			
7)	Type of appl	ication: ADD AUTHORISATIONS/ROUTES	8)	<b>Operating Licence Number:</b> LGKZN0103000380			
9)	Vehicle Type	: MINIBUS	10)	1 X 14 (SEATED) + 0 (STANDING)			
11)	Region: AMA	JUBA					
12.1	From Osiz called Nin	Osizweni to Newcastle Mall From Osizweni Taxi Rank pick up passengers at Obi Street, left to P483, pick up passengers reach the place called Nine Miles, pick up passengers, pass Madadeni Intersection, left to N11, pick and drop up passengers, right to Allen Street, left to Newcastle Mall and return on the same route.					

			<b>transport</b> Department: Transport Province of KwaZulu-Natal		<b>GAZETTE</b> LGKZNG71-2018-JAN REGION: ALL		
1)	Ар	plication N	lumber: APP0083677	2)	Gazette Number: LGKZNG71-2018-JAN		
3)	ID As	<b>NO</b> . 65072	OSIZWENI UTRECHT B.TAXI	4)	Applicant Address: PO BOX 7785 NEWCASTLE KWA-ZULU NATAL 2940		
5)			nce Holder: NOT APPLICABLE APPLICABLE	6)	Existing Licence Holder Address: NOT APPLICABLE		
7)	Ту	Type of application: ADD AUTHORISATIONS/ROUTES		8)	<b>Operating Licence Number:</b> LGKZN0103000605		
9)	Ve	hicle Type	: MIDIBUS	10)	1 X 22 (SEATED) + 0 (STANDING)		
11)	Re	gion: AMA	JUBA				
12.1		Osizweni to Newcastle Mall From Osizweni Taxi Rank pick up passengers at Obi Street, left to P483, pick up passengers reach the place called Nine Miles, pick up passengers, pass Madadeni Intersection, left to N11, pick and drop up passengers, right to Allen Street, left to Newcastle Mall and return on the same route.					

		<b>transport</b> Department: Transport Province of KwaZulu-Natal		<b>GAZETTE</b> LGKZNG71-2018-JAN REGION: ALL			
1)	Application I	Number: APP0083823	2)	Gazette Number: LGKZNG71-2018-JAN			
3)	Applicant: N ID NO. 50111 Association: ASSOCIATIC	85575083 OSIZWENI UTRECHT B.TAXI	4)	Applicant Address: P O BOX 141938 MADADENI KWAZULU-NATAL 2951			
5)	Existing Lice ID NO. NOT /	ence Holder: NOT APPLICABLE APPLICABLE	6)	Existing Licence Holder Address: NOT APPLICABLE			
7)	Type of appl	ication: ADD AUTHORISATIONS/ROUTES	8)	Operating Licence Number: LGKZN0103000215			
9)	Vehicle Type	: MINIBUS	10)	1 X 14 (SEATED) + 0 (STANDING)			
11)	Region: AMA	JUBA					
12.1	From Osiz called Nin	Osizweni to Newcastle Mall From Osizweni Taxi Rank pick up passengers at Obi Street, left to P483, pick up passengers reach the place called Nine Miles, pick up passengers, pass Madadeni Intersection, left to N11, pick and drop up passengers, right to Allen Street, left to Newcastle Mall and return on the same route.					

	<b>transport</b> Department:         Transport         Province of KwaZulu-Natal		<b>GAZETTE</b> LGKZNG71-2018-JAN REGION: ALL		
1)	Application Number: APP0083866	2)	Gazette Number: LGKZNG71-2018-JAN		
3)	Applicant: ST NDLOZI ID NO. 5306180666089 Association: OSIZWENI UTRECHT B.TAXI ASSOCIATION	4)	Applicant Address: P O BOX 621 OSIZWENI KWAZULU NATAL		
			2940		
5)	Existing Licence Holder: NOT APPLICABLE ID NO. NOT APPLICABLE	6)	Existing Licence Holder Address: NOT APPLICABLE		
7)	Type of application: ADD AUTHORISATIONS/ROUTES	8)	<b>Operating Licence Number:</b> LGKZN0103000035		
9)	Vehicle Type: MINIBUS	10)	1 X 15 (SEATED) + 0 (STANDING)		
11)	Region: AMAJUBA				
12.1	Osizweni to Newcastle Mall From Osizweni Taxi Rank pick up passengers at Obi Street, left to P483, pick up passengers reach the place called Nine Miles, pick up passengers, pass Madadeni Intersection, left to N11, pick and drop up passengers, right to Allen Street, left to Newcastle Mall and return on the same route.				

2		<b>transport</b> Department: Transport Province of KwaZulu-Natal		<b>GAZETTE</b> LGKZNG71-2018-JAN REGION: ALL			
1)	Application	Number: APP0085170	2)	Gazette Number: LGKZNG71-2018-JAN			
3)	Applicant: E ID NO. 6512 Association ASSOCIATIO	185533088 : OSIZWENI UTRECHT B.TAXI	4)	Applicant Address: P O BOX 80176 NEWCASTLE KWAZULU-NATAL 2952			
5)		ence Holder: NOT APPLICABLE APPLICABLE	6)	Existing Licence Holder Address: NOT APPLICABLE			
7)	Type of app	lication: ADD AUTHORISATIONS/ROUTES	8)	Operating Licence Number: LGKZN0103000467			
9)	Vehicle Typ	e: MINIBUS	10)	1 X 15 (SEATED) + 0 (STANDING)			
11)	Region: AM	Region: AMAJUBA					
12.1	From Osi called Nir	Osizweni to Newcastle Mall From Osizweni Taxi Rank pick up passengers at Obi Street, left to P483, pick up passengers reach the place called Nine Miles, pick up passengers, pass Madadeni Intersection, left to N11, pick and drop up passengers, right to Allen Street, left to Newcastle Mall and return on the same route.					

			<b>transport</b> Department: Transport Province of KwaZulu-Natal			GAZETTE LGKZNG71-2018-JAN REGION: ALL
1)	Ар	plication N	lumber: APP0085328	2)	Gazette Number: LG	KZNG71-2018-JAN
3)	ID	NO. 69062 sociation:	P MAPHUMULO 60737087 MANDINI-SUNDUMBILI AND TUGELA TAXI	4)	Applicant Address: PO BOX4493 SUNDUMBILI 4490	
5)		isting Lice NO. 66100	nce Holder: D MAPHUMULO 55829089	6)	Existing Licence Hol BOX 4493 SUNDUMBILI KWAZULU NATAL KWA-ZULU NATAL 4490	der Address:
7)	Ty Op	<b>pe of appli</b> ERATING	cation: DECEASED TRANSFER AND NEW LICENCE	8)	Operating Licence N	umber: LKNKZN0127297
9)	Ve	hicle Type	: MINIBUS TAXI	10)	1 X 9-16 (SEATED) +	0 (STANDING)
11)	Re	gion: ILEN	IBE			
12.1		EXISTING	AUTHORITY IN THE CURRENT ROUTE NE	TWOF	RK	
		ROUTE: 3				
		Mandini Taxi Rank to Melmoth Taxi Rank. From Mandini Taxi Rank use the outward routes as stated in rou becoming Piet Retief Street turn right into Victoria Street and the Reverse Route. From Melmoth Taxi Rank turn right into Victoria Street and left in backwards to the starting point using the same forward route.			nen turn left into Melmot	h Taxi Rank.
12.2	-	From Man which char Taxi Rank Reverse R From Ulun	axi Rank to Ulundi Taxi Rank. dini Taxi Rank use the outward routes as state nges into King Dinizulu Highway in Ulundi turn	right i Street	nto Princess Magogo Š then left into King Dinizu	treet then left into Ulundi

		<b>transport</b> Department: Transport Province of KwaZulu-Natal	GAZETTE LGKZNG71-2018-JAN REGION: ALL
12.3	ROUTE: 2		
	From Man also chang proceed al	axi Rank to Eshowe Taxi Rank: dini Taxi Rank turn left into Road No.P459 becoming White Street at Isithet ges into Road No.P265, proceed along and turn left and join R102.Turn left long R66, turn left into Road No.P323 becoming John Ross Highway then r Road and into a road which leads to Eshowe Taxi Rank.	and
		e Route: dini Taxi Rank turn right into Road No.459 turn left into Road No. 258 proce id turn left into R102 then drive along as stated above to the final destination	
	and procee	g Road No.258 and turn left into N2 Free Way then left into R66 Eshowe di ed along R66 then left turn into Kangela Road and left turn in to Mangosuth Drive and left into Osborne Road then right into a road which leads to Esho	u
	then drive right into N	Route: owe Taxi Rank turn left into Main Road then right into John Ross Highway b backwards using the same forward route or from John Ross Highway proce Aangosuthu Buthelezi Drive and right into Kangela Road then right into R66 forward route.	eed into Osborne Road, then
12.4	EXISTING	AUTHORITY IN THE CURRENT ROUTE NETWORK	
	From Man	Park to Rekens/ Isithebe, Sundumbili to Isithebe Industrial Area. dini Taxi Rank drive along as detailed in route 2 above then at Isithebe turn en Street then drive along all the main streets such as Yellow Street , Brown	
		Route. ed upon pick-up points in Isithebe Industrial Area drive along all main stree same forward route.	ts back to the starting point
12.5	EXISTING	AUTHORITY IN THE CURRENT ROUTE NETWORK	
	ROUTE: 6	i	
	From Man and procee No.P237/ I	axi Rank to Mtubatuba Taxi Rank. dini Taxi Rank use the outward routes mentioned in route 2 above then alou ed along N2 Free Way. Drive along N2 and after passing KwaMsane Towns R618 proceed along then turn left into Riverview Road and then right into Ir ubatuba Road then proceed straight to the taxi rank. Route.	ship turn right into Road
	From Mtub	batuba Taxi Rank drive along Inkosi Mtubatuba Road the turn left into Inyath drive backwards using the same forward route.	hi Road

		<b>transport</b> Department: Transport Province of KwaZulu-Natal		GAZETTE LGKZNG71-2018-JAN REGION: ALL
12.6	ROUTE: 5			
	From Man becoming then in No	King Dinizulu Highway in Ulundi v ngoma still along the same route	outes as stated in route 2 above then a /hich changes back to R66 after passin turn left into Nongoma Taxi Rank.	
	Reverse R From Nong route.		6 then proceed straight to the starting p	point using the same forward
12.7	ROUTE: 7			
	From Man drive along towards R then left ar	g Road No.P459 becoming White 102,at Empangeni R102 becomes	Road No.P459 then join Road No.258 to Street at Isithebe and proceed along as Grantham Highway then turn right tow right into a drive-way which leads to En	s detailed above in route 2 vards Fourth Avenue Circle
			ad then turn left and drive into Fourth A drive back to the starting point.	venue Circle and proceed
12.8	Route 14 From Man using Tanr route	dini Taxi Rank to Empangeni Tax ner Road to Empangeni Taxi Ran	Rank, turn right from Mandini robot, tu drop off and pick up at the rank, back	irn left into R102 (N2), turn right to Mandini using the same
12.9	ROUTE: 9			
	EXISTING	AUTHORITY IN THE CURRENT	ROUTE NETWORK	
	From Man	edale Beach in Stanger turn right	rd routes as detailed in route 1 above t into Link Street and right again joining	
	Reverse R From Stan	oute. ger Taxi Rank drive backwards u	sing the same forward route.	
12.10	ROUTE: 8			
	EXISTING	AUTHORITY IN THE CURRENT	ROUTE NETWORK	
	From Man	axi Rank to Mkuze Taxi Rank. dini Taxi Rank make use of outwa ong as stated in route 14 above a	rds routes as detailed in routes 8 & 9 a nd arrive at Mkuze Taxi Rank.	bove, then along R102



### transport

Department: Transport **Province of KwaZulu-Natal** 



REGION: ALL

12.11 APPROVED ROUTES MANDINI, SUNDUMBILI & TUGELA TAXI OWNERS ASSOCIATION EXISTING AUTHORITY IN THE CURRENT ROUTE NETWORK

ROUTE: 1

Mandini Taxi Rank to Durban.

From Mandini Taxi Rank proceed along an outward road from the rank then turn right into Road No.P459, drive along then turn left into Road No.258 then proceed onto an on ramp to R102, turn left southwards along R102.At Stanger turn left into Blythedale Beach drive along R74 and then join into N2 Freeway. Proceed along N2 Freeway and turn left at Umhlanga into M41 left into M4, then proceed towards the city centre along M4 and turn right into M17W Argyle Road then left into R102 Umgeni Road. Proceed along and turn right into Leopold Street then left Market Road and then join Williams Road. Turn right into Smith Street then right into Warwick Avenue. Right into Alice Street and then left into Albert Street and park on the right into the Teacher's Centre Taxi Rank.

#### Alternative Route:

From Mandini Taxi Rank proceed as stated above in route 1. Along Road No.258 turn right into N2 Freeway drive along and at E.B. Cloete Junction turn left into N3 towards East then join Old Dutch Road becoming Alice Street then right into Market Road proceed along and drop off passengers at Berea Station then proceed along Williams Road and turn right into Smit Street and proceed as stated above to the final destination.

#### Reverse Route:

From Teacher's Centre Taxi Rank either right into Umgeni Road turn right into Leopold Street and join Conongate Road then proceed straight into N3 Freeway and drive backwards using the same forward route as stated above or drive along Umgeni Road then proceed as stated in the forward route above.

			<b>transport</b> Department: Transport Province of KwaZulu-Natal		<b>GAZETTE</b> LGKZNG71-2018-JAN REGION: ALL	
1)	Appl	ication N	lumber: APP0085654	2)	Gazette Number: LGKZNG71-2018-JAN	
3)	ID NO Asso	<b>O.</b> 63052	SB HADEBE 95695081 OSIZWENI UTRECHT B.TAXI N	4)	Applicant Address: PO BOX 73003 OSIZWENI KWAZULU- NATAL 2952	
5)			nce Holder: NOT APPLICABLE PPLICABLE	6)	Existing Licence Holder Address: NOT APPLICABLE	
7)	Туре	e of appli	cation: ADD AUTHORISATIONS/ROUTES	8)	<b>Operating Licence Number:</b> LGKZN0103000546	
9)	Vehi	cle Type	MINIBUS	10)	1 X 15 (SEATED) + 0 (STANDING)	
11)	Regi	on: AMA	JUBA			
12.1	Fi Ca	Osizweni to Newcastle Mall From Osizweni Taxi Rank pick up passengers at Obi Street, left to P483, pick up passengers reach the place called Nine Miles, pick up passengers, pass Madadeni Intersection, left to N11, pick and drop up passengers, right to Allen Street, left to Newcastle Mall and return on the same route.				

			<b>transport</b> Department: Transport Province of KwaZulu-Natal		<b>GAZETTE</b> LGKZNG71-2018-JAN REGION: ALL	
1)	Ар	plication N	lumber: APP0086256	2)	Gazette Number: LGKZNG71-2018-JAN	
3)	ID As	plicant: JZ NO. 56072 sociation: SOCIATIO	45785081 OSIZWENI UTRECHT B.TAXI	4)	Applicant Address: P O BOX51032 OSIZWENI NEWCASTLE KWAZULU- NATAL 2940	
5)			nce Holder: NOT APPLICABLE PPLICABLE	6)	Existing Licence Holder Address: NOT APPLICABLE	
7)	Ту	pe of appli	cation: ADD AUTHORISATIONS/ROUTES	8)	<b>Operating Licence Number:</b> LGKZN0103000583	
9)	Ve	hicle Type	: MINIBUS	10)	1 X 15 (SEATED) + 0 (STANDING)	
11)	Re	gion: AMA	JUBA			
12.1		Osizweni to Newcastle Mall From Osizweni Taxi Rank pick up passengers at Obi Street, left to P483, pick up passengers reach the place called Nine Miles, pick up passengers, pass Madadeni Intersection, left to N11, pick and drop up passengers, right to Allen Street, left to Newcastle Mall and return on the same route.				

			<b>transport</b> Department: Transport Province of KwaZulu-Natal		<b>GAZETTE</b> LGKZNG71-2018-JAN REGION: ALL	
1)	App	lication N	lumber: APP0086487	2)	Gazette Number: LGKZNG71-2018-JAN	
3)	Applicant: BC LANGA ID NO. 5312085418089 Association: MASIHAMBISANE BARA BUFFALO FLATS T.A		4)	Applicant Address: P O BOX 7443 DANNHAUSER KWAZULU-NATAL 3080		
5)			nce Holder: NOT APPLICABLE PPLICABLE	6)	Existing Licence Holder Address: NOT APPLICABLE	
7)	Туре	e of appli	cation: ADD AUTHORISATIONS/ROUTES	8)	Operating Licence Number: LGKZN0103000073	
9)	Vehi	cle Type	: MINIBUS	10)	1 X 15 (SEATED) + 0 (STANDING)	
11)	Regi	on: AMA	JUBA			
12.1	1 KWAMDAKANE TO NEWCASTLE MALL FROM KWAMDAKANE TAXI RANK ALONG P272 PICK UP PASSENGERS, TO MBABANE ON P272 PICK UP PASSENGERS, TO NTENDEKA ON P272 PICK UP PASSENGERS, TO KWA NTSHANGASE ON P272 PICK UP PASSENGERS, LEFT TO JOIN P296 PICK UP PASSENGERS PROCEED TO 9 MILES, LEFT TO P483 PICK UP PASSENGERS, LEFT TO N11 AND RIGHT TO ALLEN STREET, PASS BLACK ROCK CASINO, LEFT TO OAK STREET INTO NEWCASTLE MALL TAXI RANK AND RETURN ON THE SAME ROUTE.					

		<b>transport</b> Department: Transport Province of KwaZulu-Natal		<b>GAZETTE</b> LGKZNG71-2018-JAN REGION: ALL	
1)	Application I	Number: APP0085965	2)	Gazette Number: LGKZNG71-2018-JAN	
3)	Applicant: B ID NO. 62120 Association: ASSOCIATIC	945836082 OSIZWENI UTRECHT B.TAXI	4)	Applicant Address: P O BOX 50660 OSIZWENI KWAZULU-NATAL 2952	
5)	Existing Lice ID NO. NOT /	ence Holder: NOT APPLICABLE APPLICABLE	6)	Existing Licence Holder Address: NOT APPLICABLE	
7)	Type of appl	ication: ADD AUTHORISATIONS/ROUTES	8)	Operating Licence Number: LGKZN0103000685	
9)	Vehicle Type	: MINIBUS	10)	1 X 13 (SEATED) + 0 (STANDING)	
11)	Region: AMA	JUBA			
12.1	I Osizweni to Newcastle Mall From Osizweni Taxi Rank pick up passengers at Obi Street, left to P483, pick up passengers reach the place called Nine Miles, pick up passengers, pass Madadeni Intersection, left to N11, pick and drop up passengers, right to Allen Street, left to Newcastle Mall and return on the same route.				

			<b>transport</b> Department: Transport Province of KwaZulu-Natal		<b>GAZETTE</b> LGKZNG71-2018-JAN REGION: ALL
1)	Applicat	ion	Number: APP0087249	2)	Gazette Number: LGKZNG71-2018-JAN
3)	ID NO. 5	3120	C LANGA )85418089 : MASIHAMBISANE BARA BUFFALO FLATS	4)	Applicant Address: P O BOX 7443 DANNHAUSER KWAZULU-NATAL 3080
5)			ence Holder: NOT APPLICABLE APPLICABLE	6)	Existing Licence Holder Address: NOT APPLICABLE
7)	Type of	appl	ication: ADD AUTHORISATIONS/ROUTES	8)	<b>Operating Licence Number:</b> LGKZN0103000553
9)	Vehicle	Гуре	e: MINIBUS	10)	1 X 15 (SEATED) + 0 (STANDING)
11)	Region:	AMA	AJUBA		
12.1	KWAMDAKANE TO NEWCASTLE MALL FROM KWAMDAKANE TAXI RANK ALONG P272 PICK UP PASSENGERS, TO MBABANE ON P272 PICK UP PASSENGERS, TO NTENDEKA ON P272 PICK UP PASSENGERS, TO KWA NTSHANGASE ON P272 PICK UP PASSENGERS, LEFT TO JOIN P296 PICK UP PASSENGERS PROCEED TO 9 MILES, LEFT TO P483 PICK UP PASSENGERS, LEFT TO N11 AND RIGHT TO ALLEN STREET, PASS BLACK ROCK CASINO, LEFT TO OAK STREET INTO NEWCASTLE MALL TAXI RANK AND RETURN ON THE SAME ROUTE.				

		<b>transport</b> Department: Transport Province of KwaZulu-Natal		<b>GAZETTE</b> LGKZNG71-2018-JAN REGION: ALL	
1)	Application I	Number: APP0087348	2)	Gazette Number: LGKZNG71-2018-JAN	
3)	Applicant: M ID NO. 55030 Association: T.A		4)	Applicant Address: PO BOX 16682 OSIZWENI KWAZULU-NATAL 2940	
5)	Existing Lice ID NO. NOT /	ence Holder: NOT APPLICABLE APPLICABLE	6)	Existing Licence Holder Address: NOT APPLICABLE	
7)	Type of appl	ication: ADD AUTHORISATIONS/ROUTES	8)	Operating Licence Number: LGKZN0103000527	
9)	Vehicle Type	: MINIBUS	10)	1 X 15 (SEATED) + 0 (STANDING)	
11)	Region: AMA	JUBA			
12.1	2.1 KWAMDAKANE TO NEWCASTLE MALL FROM KWAMDAKANE TAXI RANK ALONG P272 PICK UP PASSENGERS, TO MBABANE ON P272 PICK UP PASSENGERS, TO NTENDEKA ON P272 PICK UP PASSENGERS, TO KWA NTSHANGASE ON P272 PICK UP PASSENGERS, LEFT TO JOIN P296 PICK UP PASSENGERS PROCEED TO 9 MILES, LEFT TO P483 PICK UP PASSENGERS, LEFT TO N11 AND RIGHT TO ALLEN STREET, PASS BLACK ROCK CASINO, LEFT TO OAK STREET INTO NEWCASTLE MALL TAXI RANK AND RETURN ON THE SAME ROUTE.				

			<b>transport</b> Department: Transport Province of KwaZulu-Natal		GAZETTE LGKZNG71-2018-JAN REGION: ALL
1)	Ap	plication N	lumber: APP0088217	2)	Gazette Number: LGKZNG71-2018-JAN
3)	ID As	NO. 52112	OSIZWENI UTRECHT B.TAXI	4)	Applicant Address: P.O BOX 51060 OSIZWENI 2986
5)			nce Holder: NOT APPLICABLE PPLICABLE	6)	Existing Licence Holder Address: NOT APPLICABLE
7)	Ту	pe of appli	cation: ADD AUTHORISATIONS/ROUTES	8)	<b>Operating Licence Number:</b> LGKZN0103000625
9)	Ve	hicle Type	: MINIBUS	10)	1 X 13 (SEATED) + 0 (STANDING)
11)	Re	gion: AMA	JUBA		
12.1	Osizweni to Newcastle Mall From Osizweni Taxi Rank pick up passengers at Obi Street, left to P483, pick up passengers reach the place called Nine Miles, pick up passengers, pass Madadeni Intersection, left to N11, pick and drop up passengers, righ to Allen Street, left to Newcastle Mall and return on the same route.				

			transport Department: Transport Province of KwaZulu-Natal			GAZETTE LGKZNG71-2018-JAN REGION: ALL
1)	Appli	ication N	lumber: APP0091823	2)	Gazette Number: LG	KZNG71-2018-JAN
3)	ID NO	<b>).</b> 371104	LEMBETHE 40226085 B-RANK TAXI ASSOCIATION	4)	Applicant Address: P O BOX 7288 EMPANGENI RAIL	
5)			<b>nce Holder:</b> NOT APPLICABLE PPLICABLE	6)	3910 <b>Existing Licence Hol</b> NOT APPLICABLE	der Address:
7)	Туре	of appli	cation: NEW OPERATING LICENCE	8)	Operating Licence N	umber: LKNKZN0148045
9)	Vehic	cle Type:	MINIBUS	10)	1 X 12 (SEATED) + 0	(STANDING)
11)	Regio	on: UTH	JNGULU			
12.1	Fr int rig	rom B-Ra to R66 ar ght to Bal	FROM B-RANK TO STANGER ink in Empangeni along Tanner Road into and nd turn right to R102, turn right with R74 and tu comb Road, turn right again into the Stanger F 02 and return with the same routes.	irn lef	t to King Shaka Road, t	urn left into Link Road, turn
12.2	Fr to pr	om B-Ra join R10 oceed to	FROM B-RANK TO MANDINI ink Taxi Rank in Empangeni to and along Tani 2 again turn right into Sithebe and proceed to Mandini Taxi Rank.From Mandini Taxi Rank t left at R102 and return along the same route t	Mandi urn rig	ini. Turn into White Stre ht to join White Street a	et pass Sundumbili and
12.3	Fr	om B-Ra	FROM B-RANK TO GINGINDLOVU nk Taxi Rank in Empangeni to and along Tanı 02 again and turn right to Gingindlovu Taxi Ra	ner Ro nk reti	bad and proceed to R10 urn with the same route	2 turn left at R66 and turn to B-Rank.
12.4	Fr	om B-Ra	FROM B-RANK TO MHLATHUZE VILLAGE ink in Empangeni turn left into Tanner Road ar a Road to Mhlathuze Village, and return with t			e Road, turn right with
12.5	Fr ar	om B-Ra	FROM B-RANK TO LOT 63 ink at Empangeni turn right to join Tanner Roa ght at the robot,then left to R34 to A-Rank and			
12.6	Fr ro	rom B-Ra bot, turn	FROM B-RANK TO MTUBATUBA ink Taxi Rank in Empangeni, turn right to Tanr right R102, join N2 from the South and turn rig ed to Mtubatuba Taxi Rank and return along th	ght to I	R615 to Mtuba, turn righ	
12.7	Fr N2	om B-Ra 2 from So	B-RANK TO MBAZWANA ink Taxi Rank in Empangeni turn to Tanner Ro buth and proceed to Hluhluwe off-ramp and joi n along the same route to B-Rank			
12.8	Fr tu	om B-Ra	FROM B-RANK TO MKHUZE Ink Taxi Rank in Empangeni turn right to Tann o R102, join N2 from the South and proceed to			
12.9	FF Fr ro	rom B-Ra bot, turn	ANK TO PONGOLA nk Taxi Rank in Empangeni turn right to Tann right to R102 proceed and follow N2 from the I2, right into R29 to Phongola Taxi Rank, retur	South	and proceed to Gogela	, turn around and proceed
12.1	FF Fr ro	rom B-Ra	CANK TO HLABISA Ink Taxi Rank in Empangeni turn right to join T right and join N2 North and turn left at Nkobide			

	<b>transport</b> Department:         Transport         Province of KwaZulu-Natal	<b>GAZETTE</b> LGKZNG71-2018-JAN REGION: ALL
12.11	Route 12 FROM B-RANK TO NONGOMA From B-Rank in Empangeni turn right to Tanner Road and proceed and turn left to ju join R102 proceed and join N2 North, at Nkadibe turn left and join R618 through Hla proceed along R66 to Ulundi and turn left to join R34, proceed through Melmoth and with R34 and proceed to B-Rank Taxi Rank	abisa straight to Nongoma,
12.12	Route 13 FROM B-RANK TO RICHARDS BAY CBD From B-Rank in Empangeni turn right and proceed to and along Tanner Road straig and proceed, turn left to Alumina Allee pass Alton Cafe'and come back joining Bullic left to get towards the North, and return along Bullion Boulevard to R34 and proceed Rank	on Boulevard straight and turn
12.13	ROUTE 14 FROM B-RANK TO RICHARDSBAY MEERENSEE From B-Rank Taxi Rank in Empangeni urn right to join Tanner Road and turn right t Taxi Rank and return along R34, pass Alkanstrand Beach and Alboretum and proce Empangeni along the same route	
12.14	CONDITIONS 1. PASSENGERS MAY BE PICKED UP AND OR SET DOWN ON,ONLY AT DESIC TAXI STOPS WHICH SHALL EXCLUDE BUS STOPS	GNATED TAXI RANK OR
	2. ON THE INBOUND TRIP TO DURBAN, NO PASSENGERS MAY BE PICKED UNTIL REACHING THE DURBAN TAXI RANK	P EN ROUTE FROM THE N2,
	3. ON THE RETURN TRIP TO B-RANK EMPANGENI, NO PASSENGERS MAY BE LEAVING THE N2	E SET DOWN UNTIL
	4. ENTRY OR RANKING ON PRIVATE PROPERTY IS NOT PERMITTED WITHOU OF THE LANDLORD, A COPY OF WHICH MUST BE SUPPLIED TO THE BOARD	
	5. WITHOUT HAVING ENTERED INTO AN AGREEMENT WITH OTHER OPERAT ROUTE, AS CONTEMPLATED BY SECTION 88(2)(B) OF ACT 22 OF 2000, THE F DOWN OF PASSENGERS ON SUCH ROUTE IS NOT PERMITTED, A COPY OF S SUPPLIED TO THE BOARD.	PICKING UP OR SETTING
	6. AT RANKS, WHETHER ON -STREET OR OFF - STREET, ONLY THE TAXIS TH ACCOMMODATED IN THE DEMARCATED AREA MAY OCCUPY THE RANK, EXH HOLD ELSEWHERE AT DESIGNATED HOLDING AREAS	
12.15	Route 1 From B-Rank to Durban From B-Rank in Empangeni along Tanner Road, turn right into R102, at Mtunzini Ga and turn right into and proceed with N2 to join M4 Ballito or Mount Edgecombe on ra turnright into Argyle Road and turn left to Umgeni Road (R102), turn right into Leopo Warwick Avenue snd off-load, proceed with Warwick Avenue, right into Alice Street, Rank 35 return from Osborne Road Rank and turn right First Avenue and proceed w Stanford Hill Road, turn right to Argyle Road and proceed, turn left and join M4 then to B-Rank along the same routes	amp and proced to Durban old Street and proceed to , turn left into Osborne Road o with right hand side into
12.16	Route 15 FROM B-RANK TO MANGUZA From B-Rank Taxi Rank in Empangeni turn right to join Tanner Road and proceed a robot, turn right to join R102 proceed straight and join the N2 from the South proceed join P522/1 to Bhambanana, turn right to join P522/2 to Phelandaba on the Chele to and proceed along R22 to Manguza Taxi Rank we return with R22 via Mbazwana, with the same Route.	ed along N2 and turn right to o join R22 from Mbazwana
12.17	Route 15 FROM B-RANK TO MANGUZA From B-Rank Taxi Rank in Empangeni turn right to join Tanner Road and proceed a robot, turn right to join R102 proceed straight and join the N2 from the South proceed join P522/1 to Bhambanana, turn right to join P522/2 to Phelandaba on the Chele to and proceed along R22 to Manguza Taxi Rank we return with R22 via Mbazwana, with the same Route.	ed along N2 and turn right to join R22 from Mbazwana

		<b>transport</b> Department: Transport Province of KwaZulu-Natal		<b>GAZETTE</b> LGKZNG71-2018-JAN REGION: ALL		
1)	Application I	Number: APP0090292	2)	Gazette Number: LGKZNG71-2018-JAN		
3)	ID NO. 59120	OSIZWENI UTRECHT B.TAXI	4)	Applicant Address: PO BOX 51695 OSIZWENI KWA-ZULU NATAL 2940		
5)	Existing Lice ID NO. NOT A	ence Holder: NOT APPLICABLE APPLICABLE	6)	Existing Licence Holder Address: NOT APPLICABLE		
7)	Type of appl	ication: ADD AUTHORISATIONS/ROUTES	8)	Operating Licence Number: LGKZN0103000189		
9)	Vehicle Type	: MINIBUS	10)	1 X 15 (SEATED) + 0 (STANDING)		
11)	Region: AMA	JUBA				
12.1	From Osiz called Nin	Osizweni to Newcastle Mall From Osizweni Taxi Rank pick up passengers at Obi Street, left to P483, pick up passengers reach the place called Nine Miles, pick up passengers, pass Madadeni Intersection, left to N11, pick and drop up passengers, right to Allen Street, left to Newcastle Mall and return on the same route.				

		<b>transport</b> Department: Transport Province of KwaZulu-Natal		<b>GAZETTE</b> LGKZNG71-2018-JAN REGION: ALL	
1)	Application	Number: APP0093327	2)	Gazette Number: LGKZNG71-2018-JAN	
3)	Applicant: S ID NO. 5506 Association: DISTANCE A	155417083 : MTUBATUBA TAXI OWNERS L&L	4)	Applicant Address: P O BOX 9155 ST. LUCIA	
	DIGITANCE F			3936	
5)		ence Holder: NOT APPLICABLE APPLICABLE	6)	Existing Licence Holder Address: NOT APPLICABLE	
7)	Type of appl	lication: NEW OPERATING LICENCE	8)	<b>Operating Licence Number:</b> LGKZN0603000192	
9)	Vehicle Type	e: MINIBUS	10)	1 X 15 (SEATED) + 0 (STANDING)	
11)	Region: UM	KHANYAKUDE			
12.1					
	RESTRIC	TION: ONLY DROPPING OF PASSENGERS	IS ALL	LOWED.	
12.2	MTUBAT	UBATO DURBAN.			
	ROAD, TU TO ROAD CAN ONL DURBAN ROAD, TU	JRN RIGHT ON P237 ROAD, JOIN N2 ROAD, O R102, PASS EMPANGENI, STANGER, TON Y BE DONE) THAN JOIN M41 ROAD, PASS ( , TURN RIGHT ON ARGYLE STREET, TURN JRN RIGHT TO ALICE STREET STRAIGHT T TRAIGHT TO DURBAN STATION AND RETUI	, TURI GAAT GATE GATE LEFT O UM	EFT ON INYATHI ROAD, LEFT ON RIVERVIEW N LEFT, STRAIGHT EMPANGENI, TURN RIGHT , VERULAM (DROPPING OFF PASSENGERS WAY AND JOIN M4, PROCEED STRAIGHT TO ON UMNGENI ROAD, PROCEED TO LEOPARD NGENI, TURN LEFT, PROCEED TO UMNGENI D IMMEDIATE PASSENGERS BETWEEN THE	
	RESTRIC	TIONS: NO PICKING UP ALONG THE ROUT	E.		
	ALTERNA	ATIVE ROUTE.			
	FROM APPROVED TAXI RANK IN MTUBATUBA, TURN LEFT IN INYATHI ROAD, TURN LEFT ON RIVERVIEW ROAD, TURN RIGHT ON P237 ROAD, JOIN N2, PROCEED STRAIGHT ON FREEWAY, PASS MTHUNZINI TOLLGATE, MVOTI PLAZA, TURN LEFT ON M4 ROAD, PASS BALLITO, MHLANGA, LALUCIA, STRAIGHT TO DURBAN, JOIN ARGYLE STREET, TURN LEFT UMNGENI ROAD, PROCEED LEOPARD ROAD, TURN RIGHT PROCEED TO WARWICK AVENUE, TURN RIGHT ALICE STREET, STRAIGHT TO UMNGENI ROAD, TURN LEFT, PROCEED ON UMNGENI ROAD, STRAIGHT TO DURBAN STATION AND RETURN.				
	ALTERNA	ATIVE ROUTE.			
	RIVERVIE TOLLGAT PROCEE		TURN PROC	I LEFT, PROCEED STRAIGHT PASS MTHUNZINI EED STRAIGHT, TURN LEFT ON ROAD R102,	
	ONLY DR	OPPING OF PASSENGERS IS ALLOWED.			
12.3	MTUBAT	UBA TO RICHARDSBAY.			
	TURN RIG	GHT ON P237 ROAD, JOIN N2, TURN LEFT, F	PROCI	T INYATHI ROAD, LEFT ON RIVERVIEW ROAD, EED STRAIGHT, TURN RIGHT ON D249, D P517,CROSS N2, JOIN P231, STRAIGHT TO	



# transport

Department: Transport **Province of KwaZulu-Natal** 

## GAZETTE LGKZNG71-2018-JAN

**REGION: ALL** 

**12.4** 7. MTUBATUBA TO HLUHLUWE.

FROM APPROVED TAXI RANK IN MTUBATUBA TO APPROVED TAXI RANK IN HLUHLUWE, FROM MTUBATUBA TAXI RANK, STRAIGHT TO JOHN ROSS HIGHWAY, JOIN ROAD P327, TURN LEFT JOINING RIVERVIEW ROAD, TURN RIGHT AND PROCEED STRAIGHT JOINING N2 ROAD, PROCEED STRAIGHT JOINING P453, STRAIGHT TO HLUHLUWE TAXI RANK AND RETURN.

		<b>transport</b> Department: Transport Province of KwaZulu-Natal		GAZETTE LGKZNG71-2018-JAN REGION: ALL	
1)	Application I	Number: APP0093354	2)	Gazette Number: LGKZNG71-2018-JAN	
3)	ID NO. 64113	P MTHETHWA 300618082 NOT AVAILABLE	4)	Applicant Address: P O BOX 419 MTUBATUBA	
5)	Existing Lice ID NO. NOT A	ence Holder: NOT APPLICABLE APPLICABLE	6)	3935 <b>Existing Licence Holder Address:</b> NOT APPLICABLE	
7)	Type of appl	ication: NEW OPERATING LICENCE	8)	Operating Licence Number: NOTAVAILABLE	
9)	Vehicle Type	: METERED TAXI	10)	1 X 0-8 (SEATED) + 0 (STANDING)	
11)	Region: UMK	(HANYAKUDE			
12.1	<b>2.1</b> from mtubatuba mall, in mtubatuba to various points within fifty (50) kilometers radius and return.				

		<b>transport</b> Department: Transport Province of KwaZulu-Natal			GAZETTE LGKZNG71-2018-JAN REGION: ALL	
1)	Application	Number: APP0093537	2)	Gazette Number: LG	KZNG71-2018-JAN	
3)	Applicant: T ID NO. 79022 Association:		4)	<b>Applicant Address:</b> P.O. BOX 29 BABANANGO		
5)		ence Holder: NOT APPLICABLE APPLICABLE	6)	3850 Existing Licence Hol NOT APPLICABLE	der Address:	
7)	Type of appl	ication: NEW OPERATING LICENCE	8)	Operating Licence N	umber: LKNKZN0121336	
	Vehicle Type Region: ZUL		10)	1 X 13 (SEATED) + 0	(STANDING)	
12.1						
12.1	From Bab	Empangeni anango Taxi Rank along P250 of,R34 adjoin R ı to Babanango along the same route.	:66 tur	n left into 230 and proce	eed to Empangeni A-Rank	
12.2		undee anango Taxi Rank along P250 becoming R68 axi Rank and return along the same route.	to Nqu	ithu,R68 which joins wit	h R33 and proceed to	
12.3		landini anango Taxi Rank along R34 joining with R66 i Taxi Rank and return along the same route.	throug	jh Eshowe, Gingindlovu	becoming R102 onto P415	
12.4	M41,left o	inetown anango Taxi Rank,along R34 to its juction with nto N2 right onto N3 at Spagetti Juction,left M1 and return along the same route.				
12.5		kandla anango Taxi Rank,along R34 to join with P225 ʿaxi Rank and return along the same route.	along	P225 to R68,P226 to it	s junction with P50 to	
12.6		ryheid anango Taxi Rank,along P573 to R34 North,P4 echt Street,Mason Street to rank and return alo			k Stretch Screscent,Market	
12.7	Route 7 M From Bab	lelmoth anango Taxi Rank,along P573 to R34 South to	Melm	oth Taxi Rank and retu	rn along the same route.	
12.8	From Bab	lahlabathini anango Taxi Rank,along P573 to R34 to join ju า with P244/-1 to Mahlabathini and return along าini.				
12.9		lquthu anango Taxi Rank,along Road P573,R34 Sout ng the same route.	h,P25	0 becoming R68 along	R68 direct to Nquthu and	
12.10	<ul> <li>Route 10.1) Johannesburg Plein Street</li> <li>From Babanango Taxi Rank ,along P573,R34 past Vryheid,Bloodriver,Utrecht joining the N11</li> <li>North,Volkrust,Standerton,Balfour to the junction with N11 with the N3 coming in past Heidelberg,M2 off-ramp to Harrow Road,Anderson Street,Von Willigh Street,to Plein Street Rank and return along the same route in the reserve direction.</li> </ul>					
12.1	1 Route 10.	2)				
	right into t	anango along R68 through Nquthu, Blood Rive he N11 to Volksrust to R23 along R23 into N3, treet Taxi Rank and return along the same rout	bypas			

	<b>transport</b> Department:         Transport         Province of KwaZulu-Natal	<b>GAZETTE</b> LGKZNG71-2018-JAN REGION: ALL
12.12	Route 11 Durban	
	From Babanango Taxi Rank along Road P573, R34 South to R66 past Melmoth N2, N2 to Ballitoville glide-off.	n,Eshowe, Gingindlovu onto the
	ALTERNATIVE:	
	<ul> <li>11.1. N2, left M41,left M4, Prince Alfred Street, right Ordnance Road, right Albert Centre and return along the same route.</li> <li>11.2. N2, left P445, right M4 as above.</li> <li>11.3. N2, left N3,left Old Dutch Road, becoming Alice Street, left Albert Street in and return along the same route.</li> </ul>	
12.13	<ul> <li>Route 0 CONDITIONS:</li> <li>1. PASSENGERS MAY BE PICKED UP AND /OR SET DOWN ONLY AT DESIGNATED TAXI RANKS OR TAXI STOPS, WHICH SHALL EXCLUDE BU STOPS.</li> <li>2. ON THE INBOUND TRIP TO PINETOWN, DURBAN AND JOHANNESBURG PASSENGERS MAY BE PICKED UP EN ROUTE FROM LEAVING BABANA UNTIL REACHING THE DESTINATION TAXI RANK.</li> <li>3. ON THE RETURN TRIP TO BABANANGO, NO PASSENGERS MAY BE SE DOWN UNTIL REACHING BABANANGO TAXI RANK.</li> <li>4. ENTRY OR RANKING ON PRIVATE PROPERTY IS NOT PERMITTED WITT THE WRITTEN PERMISSIONOF THE LANDLORD, A COPY OF WHICH MU BE SUPPLIED TO THE BOARD.</li> <li>5. WITHOUT HAVING ENTERED INTO AN AGREEMENT WITH OTHER OPEF ON A COMMON ROUTE AS CONTEMPLATED BY SECTION 88(2)(B) OF AT 22 OF 2000, THE PICKING UP OR SETTING DOWN OF PASSENGERS ON SUCH ROUTE ARE NOT PERMITTED.A COPY OF SUCH AGREEMENT MU SUPPLIED TO THE BOARD.</li> <li>6. RANK PERMITS ISSUED BY THE RESPECTIVE MUNICIPAL AUTHORITIE MUST BE OBTAINED AND PRODUCED IN RESPECT OF ALL LONG DISTA DESTINATIONS SUCH AS EMPANGENI, VRYHEID, PINETOWN, DURBAN / JOHANNESBURG.</li> <li>7. The allocation of any route or portion of a route is subject to the condition that it has been approved and allocated in good faith and that such route will be invalid should it transpire that the route or portion thereof will, or has caused conflict due to having been approved based on incorrect or false information supplied to the Board or as a result of an error. In such instance the operating licence must be returned to the Board for correction.</li> </ul>	S, NO NGO, T HOUT ST RATORS CT JST BE SANCE

		<b>transport</b> Department: Transport <b>Province of KwaZulu-Natal</b>		<b>GAZETTE</b> LGKZNG71-2018-JAN REGION: ALL		
1)	Application N	lumber: APP0093355	2)	Gazette Number: LGKZNG71-2018-JAN		
3)	ID NO. 64113	P MTHETHWA 00618082 NOT AVAILABLE	4)	<b>Applicant Address:</b> P O BOX 419 MTUBATUBA		
				3935		
5)	Existing Lice ID NO. NOT A	nce Holder: NOT APPLICABLE APPLICABLE	6)	Existing Licence Holder Address: NOT APPLICABLE		
7)	Type of appli	cation: NEW OPERATING LICENCE	8)	Operating Licence Number: NOTAVAILABLE		
9)	Vehicle Type	: METERED TAXI	10)	1 X 0-8 (SEATED) + 0 (STANDING)		
11)	Region: UMK	HANYAKUDE				
12.1	from mtubatuba mall, in mtubatuba to various points within fifty (50) kilometers radius and return					
12.2	from mtuba	from mtubatuba mall, in mtubatuba to various points within fifty (50) kilometers radius and return.				

		<b>transport</b> Department: Transport Province of KwaZulu-Natal		GAZETTE LGKZNG71-2018-JAN REGION: ALL		
1)	Application I	Number: APP0093357	2)	Gazette Number: LGKZNG71-2018-JAN		
3)	ID NO. 64113	P MTHETHWA 300618082 NOT AVAILABLE	4)	Applicant Address: P O BOX 419 MTUBATUBA		
5)	Existing Lice ID NO. NOT A	ence Holder: NOT APPLICABLE APPLICABLE	6)	3935 <b>Existing Licence Holder Address:</b> NOT APPLICABLE		
7)	Type of appl	ication: NEW OPERATING LICENCE	8)	Operating Licence Number: NOTAVAILABLE		
9)	Vehicle Type	: METERED TAXI	10)	1 X 0-8 (SEATED) + 0 (STANDING)		
11)	Region: UMK	(HANYAKUDE				
12.1	<b>2.1</b> from mtubatuba mall, in mtubatuba to various points within fifty (50) kilometers radius and return.					

~		transport			GAZETTE
2		Department:			
4	TANSING AND	Transport <b>Province of KwaZulu-Natal</b>			REGION: ALL
1)	Application	Number: APP0093751	2)	Gazette Number: LG	KZNG71-2018-JAN
3)	Applicant: S ID NO. 58010 Association:		4)	Applicant Address: PO BOX 7155 ESIKHAWINI 3880	
5)	Existing Lice ID NO. 50112	ence Holder: MM ZULU 205713086	6)	Existing Licence Hol P O BOX 7155 ESIKHAWINI KWA-ZULU NATAL 3887	der Address:
7)	Type of appl	ication: DECEASED TRANSFER	8)	Operating Licence N LGKZN0703000658	umber:
9)	Vehicle Type		10)	1 X 21 (SEATED) + 0	(STANDING)
	Region: UTH				
12.1	ESIKHAW	/INI TO KWADLANGEZWA.			
	FROM ESIKHAWINI AND THEREAFTER TURNING INTO MTHOMBONI ROAD ACROSS THE ROBOTS AND CARRYING STRAIGHT D1567 AND STRAIGHT ACROSS P2 (NGOYE ROAD) AND STRAIGHT INTO D361 AND THERE AFTER TURNING RIGHT TO UNGOYE UNIVERSITY, KWADLANGEZWA TAXI RANK (POST OFFICE) PICKING UP PASSENGERS AT KWADLANGEZWA TAXI RANK AND RETURN ALONG THE SAME ROUTE IN RESPECT OF ETA AND THE ROUTE DEPARTING KWADLANGEZWA TAXI RANK TO POST OFFICE, MFUNDO STREET, PICK UP AND DROP OFF PASSENGERS, STRAIGHT TO CROSS ROAD R102 TO ESIKHAWINI TAXI RANK SITUATED AT MTHOMBENI ROAD DROP OFF AND PICK UP, PASSENGERS AT ESIKHAWINI TAXI RANK AND RETURN ALONG THE SAME ROUTE IN RESPECT OF KTA, THE RETURN ROUTE FOR KTA SHALL EXACTLY BE SIMILAR AS THAT OF ETA BY DEFINITION.				
12.2	ESIKHAW	/INI (MPEMBENI) TO RICHARDS BAY.			
	MDLEBE STRAIGH TURN LE	ESIKHAWINI TAXI RANK, TURN RIGHT INTO MPUMA ROBOTS ALONG D887 TO MPEMBI T DOWN THE B10 (P106), PAST MADLANK/ FT INTO WEST CENTRAL ARTERIAL, CARR (I CITY RANK RICHARDSBAY, ALONG THE S	ENI (LI ALA, T Y STR	EXON TEA ROOM), TU URN RIGHT INTO R34 AIGHT TO BULLION B	IRN BACK ALONG D887, (JOHN ROSS PARKWAY),
12.3	ESIKHAW	/INI TO RICHARDSBAY			
	(EAST), II RIGHT IN INTO BUL	ESIKHAWINI TAXI RANK, TURN LEFT INTO I NTO MELONI (P106). CARRY STRAIGHT DO' TO R34 (JOHN ROSS PARKWAY), TURN LEI LION BOULEVARD, THEN TURN LEFT INTO E ROUTE.	WN TH FT WE	IE B10 (P106), PAST M ST CENTRAL ARTERI	IADLANKALA, TURN AL CARRY STRAIGHT
12.4	ESIKHAW	/INI TO EMPANGENI LOT 63.			
	INTO N2, SPEEDY, GARAGE	ESIKHAWINI RANK, TURN LEFT INTO MTHC LEFT INTO R34 (JOHN ROSS PARKWAY), S TURN LEFT INTO PRESIDENT SWART AVE , TURN RIGHT INTO MAXWELL STREET, TH ALONG THE SAME ROUTE.	TRAIC NUE,	GHT INTO MAIN ROAD	, OFF LOADING AT NTRAL PARK, TOTAL
12.5	ESIKHAW	/INI TO RICHARDSBAY VIA ALTON.			
	INTO MEL INTO R34 ROAD, OI RETURN. IKHWEZI	T ESIKHAWINI RANK, LEFT INTO MTHOMB ONI (P106), CARRY ON STRAIGHT DOWN (JOHN ROSS PARKWAY), TURN RIGHT INT FF LOADING AT BUS STOP (MARINGINI), STRAIGHT ACROSS ALUMINA ALLEE, OFF DEPORT BELL, SHELL GARAGE, ZCBF, DO ARD AND TURN LEFT INTO TAXI RANK RICH	THE B TO ALU LOAE LLAR	10 (P106), PAST MADL JMINA ALLEE, 100 ME DING AT AMALGAMAT DRIVE, TURN RIGHT A	ANKALA, TURN RIGHT TRES AWAY FROM THE ED, ENGINE GARAGE, AND LEFT INTO BULLION

		<b>transport</b> Department: Transport Province of KwaZulu-Natal	GAZETTE LGKZNG71-2018-JAN REGION: ALL
12.6	3. DEPAR TURN RIG TANNER I RANK, OF BACK INT RIGHT IN TO EMPA TANNER I	INI TO EMPANGENI RAIL. T ESIKHAWINI RANK, TURN LEFT INTO MTHOMBONI F GHT INTO N2 (FREEWAY), TURN LEFT INTO R34 (JOHN ROAD, OFF LOADING AT KENTUCKY, POST OFFICE, E F LOADING THEN TURN INTO MAIN ROAD, TURN LEF O R34, TURN RIGHT INTO MAXWELL STREET, THEN L FO N2 (NGOYA X ROADS) STRAIGHT NGNI CIRCLE, LEFT INTO TANNER ROAD, THEN RIGH ROAD, TURN LEFT INTO R34, RIGHT INTO MAXWELL S ENI AND RETURN ALONG THE SAME ROUTE.	I ROSS PARKWAY), STRAIGHT INTO MRICMOTORS AND TURN LEFT INTO B T AND RIGHT GRANTHAM HIGHWAY, EFT INTO LOT 63 TAXI RANK, TURN T INTO B-RANK, TURN RIGHT INTO
12.7	6. DEPAR BACK ALC MDLEBE I MADLANK OFFLOAD ROAD, LE	INI (PORT DUNFORD) TO EMPANGENI. T ESIKHAWINI RANK TO PORT DUNFORD, ALONG D5 DNG D537, TURN LEFT INTO D1597, STRAIGHT TO MA MPUMA, RIGHT INTO MELONI (P106), CARRY STRAIGH (AL, TURN LEFT INTO R34 (JOHN ROSS PARKWAY), T ING AT KENTUCKY, POST OFFICE, EMRIC MOTORS, I FT AND RIGHT INTO GRANTAM HIGHWAY, TURN RIG 63 TAXI RANK EMPANGNI, AND RETURN ALONG THE	SONGO X ROADS, TURN LEFT INTO IT DOWNTHE B10 (P106), PAST JRN LEFT INTO TANNER ROAD, LEFT INTO B-RANK, BACK INTO MAIN IT INTO MAXWELL STREET, THEN LEFT

			<b>transport</b> Department: Transport Province of KwaZulu-Natal		<b>GAZETTE</b> LGKZNG71-2018-JAN REGION: ALL	
1)	Ар	plication N	lumber: APP0094167	2)	Gazette Number: LGKZNG71-2018-JAN	
3)	ıр	plicant: LF NO. 65052 sociation:		4)	Applicant Address: P O BOX 7095 EMPANGENI RAIL 3910	
5)		isting Lice NO. 64010	nce Holder: LF JIYANE 85625089	6)	Existing Licence Holder Address: PO BOX 1228 EMPANGENI	
					3880	
7)		<b>pe of appli</b> PERATING	cation: DECEASED TRANSFER AND NEW LICENCE	8)	Operating Licence Number: LKNKZN0125308	
9)	Ve	hicle Type	: MINIBUS	10)	1 X 14 (SEATED) + 0 (STANDING)	
11)	Re	gion: UTH	UNGULU			
12.1			we (Ekuphumuleni) to Empangeni : Pick and		Emhlalini, Enkwalini, KwaQhamuka, a drop passengers to Boxer Rank return doing the	
12.2	<ol> <li>Old Eshowe (Mevamhlophe) to Empangeni:Bingoma,Esiphethwini,Enqathayi,KwaMsweli,Kheli,Qhubandaba,Mankwanyaneni,Diphini,Sundwini,M evamhlophe direct and return doing pick and drops to Boxer Rank Empangeni.</li> </ol>					
12.3	3.Old Eshowe (Nqoleni) to Empangeni Bhofanisi,Dlangubo,Fasimba,KwaMthembu,Mnqadayi,Nomnyaka,Oyemeni,Ngodini,Makhehle,Ntsheluntshelu,Mng ampondo to Boxer Rank,eMpangeni direct and return and drop doing the same.					
			TIVE ROUTE TO EMPANGENI /eightmon,straight Biyela Street turn right Bryn	e Stre	et drop off passengers Back to the Rank.	

		S	<b>transport</b> Department: Transport <b>Province of KwaZulu-Natal</b>			GAZETTE LGKZNG71-2018-JAN REGION: ALL
1)	Applicat	ion l	Number: APP0094583		2)	Gazette Number: LGKZNG71-2018-JAN
3)		8011	S ZULU 05627080 ESIKHAWINI TAXI ASSOCIATIOI	N	4)	Applicant Address: P. O. BOX 7155 ESIKHAWINI 3887
5)			ence Holder: S ZULU 080843085		6)	Existing Licence Holder Address: PO BOX 7155 ESIKHAWINI 3887
7)	Type of a	appl	ication: NORMAL TRANSFER		8)	Operating Licence Number: LGKZN0703000634
9)		•••	: MINIBUS		10)	1 X 15 (SEATED) + 0 (STANDING)
11)	<u>`</u>		UNGULU			
12.1	ESIKI	HAW	INI (MPEMBENI) TO RICHARDS I	BAY.		
	MDLE STRA TURN	BE IGH	MPUMA ROBOTS ALONG D887 T T DOWN THE B10 (P106), PAST	O MPEMBE MADLANKA RIAL, CARR	ENI (LI ALA, T Y STR	IOMBONI ROAD, CARRY STRAIGHT ACROSS EXON TEA ROOM), TURN BACK ALONG D887, FURN RIGHT INTO R34 (JOHN ROSS PARKWAY), RAIGHT TO BULLION BOULEVARD, THEN LEFT ROUTE.
12.2	ESIKI	HAW	INI TO RICHARDSBAY			
	(EAS <sup>-</sup> RIGH INTO	T), IN T IN BUL	NTO MELONI (P106). CARRY STR TO R34 (JOHN ROSS PARKWAY)	AIGHT DO\ ), TURN LEF	NN TH FT WE	DMBONI ROAD, RIGHT INTO MDLEBE MPUMA HE B10 (P106), PAST MADLANKALA, TURN EST CENTRAL ARTERIAL CARRY STRAIGHT I CITY RANK RICHARDSBAY, RETURN ALONG
12.3	ESIKI	HAW	INI TO EMPANGENI LOT 63.			
	INTO SPEE GARA	N2, DY, GE,	LEFT INTO R34 (JOHN ROSS PA TURN LEFT INTO PRESIDENT S	RKWAY), S WART AVE	TRAIC NUE,	NI ROAD, STRAIGHT INTO D1567, TURN RIGHT GHT INTO MAIN ROAD, OFF LOADING AT OFF LOADING AT CENTRAL PARK, TOTAL EFT INTO LOT 63 TAXI RANK EMPANGENI AND
12.4	ESIKI	HAW	INI TO RICHARDSBAY VIA ALTO	N.		
	INTO INTO ROAL RETU IKHW	Mel R34 D, Of IRN. 'EZI	ONI (P106), CARRY ON STRAIGI (JOHN ROSS PARKWAY), TURN FF LOADING AT BUS STOP (MAR STRAIGHT ACROSS ALUMINA A DEPORT BELL, SHELL GARAGE,	HT DOWN T I RIGHT INT RINGINI), ALLEE, OFF , ZCBF, DOI	THE B TO ALU LOAE LAR	COAD, RIGHT INTO MDLEBE MPUMA (EAST), 810 (P106), PAST MADLANKALA, TURN RIGHT UMINA ALLEE, 100 METRES AWAY FROM THE DING AT AMALGAMATED, ENGINE GARAGE, DRIVE, TURN RIGHT AND LEFT INTO BULLION SBAY, AND RETURN ALONG THE SAME ROUTE.
12.5	ESIKI	HAW	INI TO EMPANGENI RAIL.			
	TURN TANN RANH BACK RIGH TO EI TANN	i ric Ier (, of ( int ( int Mpa Ier	GHT INTO N2 (FREEWAY), TURN ROAD, OFF LOADING AT KENTU FF LOADING THEN TURN INTO M O R34, TURN RIGHT INTO MAXV TO N2 (NGOYA X ROADS) STRAI NGNI CIRCLE, LEFT INTO TANNI	LEFT INTO ICKY, POST IAIN ROAD, VELL STRE IGHT ER ROAD, 1 GHT INTO M	R34 ( OFFI TURN ET, TH THEN MAXW	BONI ROAD, CARRY STRAIGHT INTO D1567, (JOHN ROSS PARKWAY), STRAIGHT INTO ICE, EMRICMOTORS AND TURN LEFT INTO B N LEFT AND RIGHT GRANTHAM HIGHWAY, HEN LEFT INTO LOT 63 TAXI RANK, TURN RIGHT INTO B-RANK, TURN RIGHT INTO VELL STREET, LEFT INTO LOT 63, TAXI RANK

		<b>transport</b> Department: Transport Province of KwaZulu-Natal	GAZETTE LGKZNG71-2018-JAN REGION: ALL
12.6	ESIKHAW	/INI (PORT DUNFORD) TO EMPANGENI.	
	BACK ALC MDLEBE MADLANI OFFLOAE ROAD, LE	T ESIKHAWINI RANK TO PORT DUNFORD, ALON ONG D537, TURN LEFT INTO D1597, STRAIGHT T MPUMA, RIGHT INTO MELONI (P106), CARRY STR (AL, TURN LEFT INTO R34 (JOHN ROSS PARKWA DING AT KENTUCKY, POST OFFICE, EMRIC MOTO EFT AND RIGHT INTO GRANTAM HIGHWAY, TURN 63 TAXI RANK EMPANGNI, AND RETURN ALONG	O MASONGO X ROADS, TURN LEFT INTO RAIGHT DOWNTHE B10 (P106), PAST AY), TURN LEFT INTO TANNER ROAD, DRS, LEFT INTO B-RANK, BACK INTO MAIN N RIGHT INTO MAXWELL STREET, THEN LEFT
12.7	ESIKHAW	/INI TO DURBAN.	
	STRAIGH	ESIKHAWINI RANK, CARRY STRAIGHT INTO D156 T AND TURN RIGHT INTO ARGYLE ROAD, TURN ) STREET, OFF LOADING AT DURBAN STATION, ( ; AT BEREA NEW MARKET DURBAN, RETURN AL(	LEFT INTO UMGENI ROAD, TURN RIGHT INTO CARRY STRAIGHT TO MARKET STREET, OFF

			<b>transport</b> Department: Transport Province of KwaZulu-Natal		<b>GAZETTE</b> LGKZNG71-2018-JAN REGION: ALL
1)	Ар	plication N	Number: APP0094265	2)	Gazette Number: LGKZNG71-2018-JAN
3)	Ъ	plicant: DI NO. 52122 sociation:		4)	Applicant Address: P O BOX 589 PAULPIETERSBURG KWAZULU NATL 3180
5)			nce Holder: NOT APPLICABLE APPLICABLE	6)	Existing Licence Holder Address: NOT APPLICABLE
7)	Ту	pe of appli	cation: NEW OPERATING LICENCE	8)	Operating Licence Number: NOTAVAILABLE
9)	Ve	hicle Type	: OTHER	10)	1 X 0 (SEATED)
11)	Re	gion: UTH	UKELA		
12.1	1	SCHOLAF	S AND THEIR PERSONNAL EFFECTS:		
		FROM NC PICK UP I JOUBERT LOCATIOI KHANYAN MANTSHI MAIN ROA LEADS MI THEN TO GOING TH	0.8 KERK STREET, PAULPIETERSBURG KIDS FROM KRUGER STREET AND WOLMA STREET AND JOIN ON THE MAIN ROAD (F N. IN DUMBE LOCATION THERE ARE NO S IJALO HIGH SCHOOL USING THE MAIN RO NGA PRIMARY SCHOOL THEN DRIVE BACH AD AFTER PICKING KIDS FROM THE LOCA E BACK TO PAULPIETERSBURG TOWN WH	PIET R TREE AD WI ( TO F TION / IERE I RY, I U	ITIEF ROAD) WHICH IS 3KM TO DUMBE T NAMES, I JUST DRIVE DOWN PASS HICH TURNS ME TO SUKUMA CRECHE AND PAULPIETERSBERG TOWN USING THE SAME AS WELL. I TURN TO PIET RITIEF ROAD WHICH DROP KIDS AT PAULPIETERSBURG PRIMARY ISE KRUGER STREET AND MARKET STREET

			<b>transport</b> Department: Transport <b>Province of KwaZulu-Natal</b>			<b>GAZETTE</b> LGKZNG71-2018-JAN REGION: ALL
1)	Applica	tion	Number: APP0094405	2)	Gazette Number: LG	KZNG71-2018-JAN
3)	ID NO.	47013	J BEUKES 315044080 3 NOT AVAILABLE	4)	Applicant Address: P O BOX 437 RICHARDS BAY 3900	
5)			ence Holder: NOT APPLICABLE APPLICABLE	6)	Existing Licence Ho NOT APPLICABLE	lder Address:
7)	Type of	appl	ication: NEW OPERATING LICENCE	8)	Operating Licence N	lumber: NOTAVAILABLE
9)	Vehicle	Туре	e: OTHER	10)	1 X 0 (SEATED)	
11)	Region	: UTH	IUNGULU			
12.1	ı xxx	XXX>	XXX			
12.2	DISS TO T 1ST BRA TUR SCH TUR VER VEL TO T THE AMM	SOTIS TURN ROB CKEI N LE OOL BEN/ D & V THE 3 MAIN	FISCUS FEN AQUADENE RICHARDS BAY S DRIFT, LEFT INTO ACORUS ANCHOR, S LEFT INTO VIA AMMANNIA, TURN LEFT A OT, TURN LEFT INTO VIA FIBROSA BRACH NHAM BAY PRIMARY SCHOOL- DROP OFF FT INTO VIA FIBROSA, TURN RIGHT INTO OROP OFF- CONTINUE TO RICHARDS BA FT INTO THE MAIN ROAD M231, CONTINU A, CONTINUE TO WEIGELA, AND TURN RIG LEI PRIMARY SCHOOL DROP OFF- MAK WAY STOP, TURN LEFT INTO VIA VERBE N ROAD M231, CONTINUE OVER THE 1ST, IA- AQUADENE- TURN RIGHT INTO ACOR JRN RIGHT INTO HIPPO FIG AND STOP A	TOP AT AT ROB KENHAI - CONT VIA DA AY SEC E TO T GHT IN E A U T ENA, CC , 2ND, A US AN	COMMUNITY CENTR OT INTO MAIN ROAD M, TURN LEFT INTO F TINUE- TURN RIGHT II VALIA AND STOP AT ONDARY SCHOOL, C HE NEXT ROBOT, TUF TO WEIGELA, CONTIN URN, TURN RIGHT IN URN, TURN RIGHT IN NTINUE TO THE ROB ND AT THE 3RD ROB CHOR, CONTINUE TUF	TO PICK UP. CONTINUE M231, CONTINUE TO THE ICH TOIL AND STOP AT NTO GIBBUM GROVE, BRACKENHAM PRIMARY ONTINUE TO THE ROBOT RN LEFT INTO VIA IUE AND TURN LEFT INTO TO WEIGELA, CONTINUE IOT, TURN RIGHT INTO VIA RN RIGHT INTO DISSOTIS
12.3	INTO TUR OVE STO ROE WAY A U WAY PRIM CON INTO CON MAII VIA	D DIS N LE R TH P, TL OT C STC TURN STC MERY ITINU D ESS ITINU N RO AMM	OT 13130- AQUADENE 41 FISCUS FEN RIG SOTIS DRIFT- LEFT TURN INTO ACORUS FT INTO VIA AMMANNIA, LEFT TURN AT T E 1ST, 2ND, 3RD, 4TH, 5TH ROBOT, TURN JRN LEFT INTO SILIGNA AND STOP AT JO ROSS OVER TO THE 3 WAY STOP- TURN JP- TURN LEFT INTO ESSENWOOD WAY, I N AND STOP AT THE 3 WAY STOP, TURN F P, CROSS OVER AND TURN RIGHT INTO SCHOOL. DROP OFF- CONTINUE TO TH IE TO HOER SCHOOL RICHARDS BAY, DR SENWOOD WAY, CONTINUE TO THE ROBO IE TO THE ROBOT- TURN RIGHT INTO ALE AD M231. CONTINUE OVER THE 1ST, 2NE ANNIA- AQUADENE, TURN RIGHT INTO AC GHT INTO HIPPO FIG AND STOP AT 41 FIS	ANCOF HE ROI I RIGHT HN ROS RIGHT I DROP ( RIGHT I WATEF E 3 WA COP OF DT- TU BIZA, CO D, 3RD, CORUS	R- STOP AT THE COM BOT INTO THE MAIN F INTO VIA CASSIAND SS COLLEGE, DROP ( INTO VIA RICHARDIA PF- AT RICHARDIA P NTO VIA RICHARDIA, RBERRY WOOD TO ST Y STOP, TURN RIGHT F- CONTINUE TO 3 W/ RN LEFT INTO EASTE ONTINUE TO THE ROI AND AT THE 4TH ROI ANCOR, TURN RIGHT	MUNITY CENTRE PICK UP, ROAD M231 CONTINUE RA, CONTINUE TO THE DFF- CONTINUE TO THE 3 RIMERY SCHOOL, MAKE CONTINUE TO THE 3 TOP AT ARBORETUM INTO VIA RICHARDIA, AY STOP- TURN LEFT N CENTRAL ARIA, BOT- TURN RIGHT INTO SOT-TURN RIGHT INTO INTO DISSOTIS DRIFT,

			<b>transport</b> Department: Transport Province of KwaZulu-Natal			GAZETTE LGKZNG71-2018-JAN REGION: ALL
1)	Ар	plication N	lumber: APP0094613	2)	Gazette Number: LG	KZNG71-2018-JAN
3)	ID	plicant: TF NO. 47072 sociation:		4)	Applicant Address: P.O BOX 767 ESIKHAWINI	
5)			nce Holder: NOT APPLICABLE \PPLICABLE	6)	3887 <b>Existing Licence Hol</b> NOT APPLICABLE	der Address:
7)	Ту	pe of appli	cation: NEW OPERATING LICENCE	8)	Operating Licence N	umber: LKNKZN0119727
9)	Vel	hicle Type	: MINIBUS	10)	1 X 9 (SEATED) + 0 (\$	STANDING)
11)	Re	gion: UTH	UNGULU			
12.1		Depart Esi carry straig	INI TO RICHARDSBAY khawini Taxi Rank, turn left into Mthomboni Ro ght down the B10 (P106), past Madlankala, tur terial carry straight into Bullion Boulevard, then	n right	into R34 (John Ross P	arkway), turn left West
12.2		Depart Esi straight do Allee, 100 Allee, off lo	INI TO RICHARDSBAY via Alton khawini Rank, left into Mthomboni Road, right wn the B10 (P106), past Madlankala, turn righ metres away from the road, off loading at bus pading at Amalgamated, Engine Garage, Ikhwe eft into Bullion Boulevard and turn left into Taxi	t into I stop (l ezi dej	R34 (John Ross Parkwa Maringini), return back s port Bell, Shell Garage,	y), turn right into Alumina traight across Alumina ZCBF, Dollar Drive, turn
12.3	<ul> <li>ROUTE 3.</li> <li>ESIKHAWINI TO EMPANGENI RAIL</li> <li>Depart Esikhawini Rank, turn left into Mthomboni Road, carry straight into D1567, turn right into N2 (freeway), turn left into R34 (John Ross Parkway), straight into Tanner Road, off loading at Kentucky, Post Office, Emric Motors and turn left into B Rank, off loading then turn into Main Road, turn left and right Grantham Highway, back into R34, turn right into Maxwell Street, then left into Lot 63 Taxi Rank, turn right into N2 (Ngoya x Roads) straight to Empangni Circle, left into Tanner Road, then right into B-Rank, turn right into Tanner Road, turn left into R34, right into Maxwell Street, left into Lot 63, taxi rank Empangeni and return along the same route</li> </ul>					Post Office, Emric Motors nam Highway, back into goya x Roads) straight to toad, turn left into R34, right
12.4	ROUTE 4. ESIKHAWINI TO EMPANGENI LOT 63 Depart Esikhawini Rank, turn left into Mthomboni Road, straight into D1567, turn right into N2, left into R34 (John Ross Parkway), straight into Main Road, off loading at Speedy, turn left into President Swart Avenue, off loading at Central Park, Total Garage, turn right into Maxwell Street, then left into Lot 63 Taxi Rank Empangeni and return along the same route					
12.5		Depart Esi D887 to M right into R	INI (MPEMBENI) TO RICHARDSBAY khawini Taxi Rank, turn right into Mthomboni F pembeni (Lexon tea room), turn back along D8 34 (John Ross Parkway), turn left into West C xi City Rank Richardsbay, along the same rout	887, st entral	raight down the B10 (P	106), past Madlankala, turn

	<b>transport</b> Department:         Transport         Province of KwaZulu-Natal	GAZETTE LGKZNG71-2018-JAN REGION: ALL
12.6	ROUTE 6. ESIKHAWINI (PORT DUNFORD) TO EMPANGENI Depart Esikhawini Rank to Port Dunford, along D537 to kwaMoli tea room and turn D1597, straight to Masongo X Roads, turn left into Mdlebe Mpuma, right into Meloni the B10 (P106), past Madlankal, turn left into R34 (John Ross Parkway), turn left int Kentucky, Post Office, Emric Motors, left into B-Rank, back into Main Road, left and turn right into Maxwell Street, then left into Lot 63 Taxi Rank Empangni, and return a	i (P106), carry straight down to Tanner Road, offloading at I right into Grantam Highway,
12.7	ROUTE 7. ESIKHAWINI TO DURBAN Depart Esikhawini Rank, carry straight into D1567, turn left into N2 Freeway, carry of Argyle Road, turn left into Umgeni Road, turn right into Leopold Street, off loading a to Market Street, off loading at Berea New Market Durban, return along the same ro	t Durban Station, carry straight
12.8	<ul> <li>ROUTE 00 CONDITIONS:</li> <li>1.PASSENGERS MAY BE PICKED UP AND/OR SET DOWN ONLY AT DESIGNAT TAXI RANK OR TAXI STOP, WHICH SHALL EXCLUDE BUS STOPS.</li> <li>2.ENTRY OR RANKING ON PRIVATE PROPERTY IS NOT PERMITTED WITHOU WRITTEN PERMISSION OF THE LANDLORD, A COPY OF WHICH MUST BE SUPPLIED TO THE BOARD.</li> <li>3.WITHOUT HAVING ENTERED INTO AN AGREEMENT WITH OTHER OPERATO ON A COMMON ROUTE, AS CONTEMPLATED BY SECTION 88(2)(B) OF ACT 22 OF 2000, THE PICKING UP OR SETTING DOWN OF PASSENGERS ON SUCH ROUTE IS NOT PERMITTED. A COPY OF SUCH AGREEMENT MUST BI SUPPLIED TO THE BOARD.</li> <li>4.AT RANKS, WHETHER ON – STREET OR OFF – STREET, ONLY THE TAXIS THAT CAN BE ACCOMODATED IN THE DEMARCATED AREA MAY OCCUPY T RANK, EXCESS VEHICLES MUST HOLD ELSEWHERE AT DESIGNATED HOLDING AREAS.</li> <li>5.RANK PERMITS OR LETTERS OF AUTHORITY MUST BE PRODUCED IN RESPECT OF ALL RANKS IN MUNICIPAL AREAS, IN PARTICULAR MAJOR TOWNS AND CITIES AND IN PARTICULAR INTER-PROVINCIAL DESTINATIONS.</li> <li>6.THE ALLOCATION OF ANY ROUTE OR PORTION OF A ROUTE IS SUBJECT TO THE CONDITION THAT IT HAS BEEN APPROVED AND ALLOCATED IN GOOD FAITH AND THAT SUCH ROUTE WILL BE INVALID SHOULD IT TRANSPIRE THAT THE ROUTE OR PORTION THEREOF WILL, OR HAS CAUSED CONFLICT DUE TO IT HAVING BEEN APPROVED BASED ON INCORRECT OR FALSE INFORMATION SUPPLIED TO THE BOARD OR AS A RESULT OF AN ERROR. IN SUCH INSTANCE THE OPERATING LICENCE MUST BE RETURNED TO THE BOARD FOR CORRECTION.</li> <li>7.THE VEHICLE MUST BE COVERED BY MOTOR VEHICLE INSURANCE AS WE AS PERSONAL LIABILITY INSURANCE</li> </ul>	JT ORS E THE

		transport Department: Transport Province of KwaZulu-Natal		GAZETTE LGKZNG71-2018-JAN REGION: ALL	
1)	Application	Number: APP0094684	2)	Gazette Number: LGKZNG71-2018-JAN	
3)	ID NO. 62071	B MTHETHWA 110529083 INSELENI TAXI ASSOCIATION	4)	Applicant Address: PO BOX 81557 EMPANGENI 3880	
5)	Existing Lice ID NO. 56111	ence Holder: M HLABISA 15455080	6)	Existing Licence Holder Address: P O BOX 81557 EMPANGENI	
				3380	
7)	Type of appl	ication: NORMAL TRANSFER	8)	<b>Operating Licence Number:</b> LGKZN0703000220	
9)	Vehicle Type	: MINIBUS	10)	1 X 14 (SEATED) + 0 (STANDING)	
11)	Region: UTH	IUNGULU			
12.1	NSELENI	TO MTUBATUBA.			
	NSELENI TAXI RANK TURN LEFT INTO N2, PROCEED ALONG N2 AND TURN RIGHT INTO R102 & PROCEED TO MTUBATUBA TAXI RANK AND RETURN.				
12.2	NSELENI	INTO N2, PROCEED ALONG N2, TURN I	_EFT INTC	) MKHUZE TAXI RANK AND RETURN.	
12.3	TURN RIG RIGHT BY RAIL, THE	GHT LEAVING N2 TO R34 ROAD TO EMP ( USING TANNER ROAD, LEAVE TANNE	PANGENI F R ROAD S 7 USING T	G N2 SOUTH DRIVING TO EMPANGENI RAIL, RAIL, TURN LEFT TO MAIN ROAD THEN TURN STRAIGHT TO THE TAXI RANK AT EMPANGENI ANNER ROAD, TURN LEFT JOINING MAXWELL TURN.	

1)	Application I	transport         Department:         Transport         Province of KwaZulu-Natal         Number: APP0094686	2)		GAZETTE LGKZNG71-2018-JAN REGION: ALL
1	Applicant: T		4)	Applicant Address:	
	ID NO. 72060		-,	P O BOX 7135 EMPANGENI RAIL	
				3910	
5)	Existing Lice ID NO. 39101	ence Holder: MP NDABA 05885088	6)	Existing Licence Hold P O BOX 7135 EMPANGENI RAIL 3910	ler Address:
7)	Type of appl	ication: DECEASED TRANSFER	8)	Operating Licence Nu LGKZN0703000368	ımber:
	Vehicle Type		10)	1 X 12 (SEATED) + 0 (	STANDING)
<u> </u>	Region: UTH				
12.1	ROAD AN	RANK TO MHLATHUZE VILLAGE FROM B D PROCEED TO JOIN NGWELEZANE ROA JZE VILLAGE, AND RETURN WITH THE SA	AD, TUR	N RIGHT WITH INKAN	-
12.2	PROCEE	RANK TO LOT 63 FROM B-RANK AT EMPA D LEFT TO JOIN R34 TO CENTRAL PARK, R34 TO A-RANK AND PROCEED TO LOT 6	LOFTHE	IM AND TURN RIGHT A	AT THE ROBOT, THEN
12.3	ROAD AN THE SOU	RANK TO MTUBATUBA: FROM B-RANK TA D PROCEED AND TURN LEFT TO JOIN R: TH AND TURN RIGHT TO R615 TO MTUBA D TO MTUBATUBA TAXI RANK AND RETU	34 AT TH A, TURN	E ROBOT, TURN RIGI RIGHT TO INKOSI MT	HT R102, JOIN N2 FROM JBATUBA ROAD AND
12.4	ROAD AN AND FOL	RANK TO PONGOLA :FROM B-RANK TAX D PROCEED AND TURN LEFT TO JOIN R: LOW N2 FROM THE SOUTH AND PROCEE HE N2, RIGHT INTO R29 TO PHONGOLA 1	34 AT TH ED TO G	HE ROBOT, TURN RIGH OGELA, TURN AROUN	HT TO R102 PROCEED D AND PROCEED
12.5	ROAD AN	RANK TO HLABISA FROM B-RANK TAXI R D PROCEED AND TURN LEFT TO JOIN R N LEFT AT NKOBIDE TO JOIN R618 TO HI	34 AT TH	HE ROBOT TURN RIGH	IT AND JOIN N2 NORTH
12.6	PROCEEI R102, TUI TURN RIC	RANK TO STANGER: FROM B-RANK IN EI O WITH R102 UNTIL REACHING GINGINDL RN RIGHT WITH R74 AND TURN LEFT TO GHT TO BALCOMB ROAD, TURN RIGHT AG FT TO BALCOMB ROAD AND TURN RIGHT	LOVU, T KING SI GAIN IN	URN LEFT INTO R66 A HAKA ROAD, TURN LE TO THE STANGER RAM	ND TURN RIGHT TO FT INTO LINK ROAD, NK. FROM STANGER
12.7	TURN INT SITHEBE TO MAND	RANK TO MANDINI: FROM B-RANK TAXI F O R102 AND TURN INTO R66 AND TURN AND PROCEED TO MANDINI. TURN INTO INI TAXI RANK. FROM MANDINI TAXI RAN O R258 TO R102, TURN LEFT AT R102 AN	RIGHT WHITE NK TURN	TO JOIN R102 AGAIN T STREET PASS SUNDU NRIGHT TO JOIN WHIT	URN RIGHT INTO IMBILI AND PROCEED E STREET AND TURN
12.8	ROAD AN	RANK TO GINGINDLOVU :FROM B-RANK D PROCEED TO R102 TURN LEFT AT R66 NDLOVU TAXI RANK RETURN WITH THE	S AND T	JRN RIGHT TO R102 A	
12.9	LEFT TO HLUHLUV	RANK TO MBAZWANA: FROM B-RANK TAX JOIN R34 AT ROBOT, TURN RIGHT TO R1 VE OFF-RAMP AND JOIN R22 TO MBAZW/ ALONG THE SAME ROUTE TO B-RANK.	02, JOIN	N2 FROM SOUTH AN	D PROCEED TO
12.1	AND PRO	RANK TO MKHUZE: FROM B-RANK TAXI F CEED AND TURN LEFT TO JOIN R34 AT 1 ND PROCEED TO MKHUZE TAXI RANK AF	THE ROE	BOT TURN RIGHT TO F	102, JOIN N2 FROM THE



transport

Department: Transport **Province of KwaZulu-Natal**  GAZETTE LGKZNG71-2018-JAN

**REGION: ALL** 

12.11 FROM B-RANK TO NONGOMA: FROM B-RANK IN EMPANGENI TURN RIGHT TO TANNER ROAD AND PROCEED AND TURN LEFT TO JOIN R34 AT THE ROBOTS TURN RIGHT JOIN R102 PROCEED AND JOIN N2 NORTH, AT NKADIBE TURN LEFT AND JOIN R618 THROUGH HLABISA STRAIGHT TO NONGOMA, PROCEED ALONG R66 TO ULUNDI AND TURN LEFT TO JOIN R34, PROCEED THROUGH MELMOTH AND TURN LEFT AT NKWALINE CONTINUE WITH R34 AND PROCEED TO B-RANK TAXI RANK. FROM B-RANK TO RICHARDS BAY CBD FROM B-RANK IN EMPANGENI TURN RIGHT AND PROCEED TO 12.12 AND ALONG TANNER ROAD STRAIGHT TO R34, TURN RIGHT INTO R34 AND PROCEED, TURN LEFT TO ALUMINA ALLEE PASS ALTON CAFÉ AND COME BACK JOINING BULLION BOULEVARD STRAIGHT AND TURN LEFT TO GO TOWARDS THE NORTH, AND RETURN ALONG BULLION BOULEVARD TO R34 AND PROCEED WITH THE SAME ROUTES TO B-RANK 12.13 FROM B-RANK TO RICHARDSBAY MEERENSEE FROM B-RANK TAXI RANK IN EMPANGENI TURN RIGHT TO JOIN TANNER ROAD AND TURN RIGHT TO R34 STRAIGHT TO RICHARDS BAY TAXI RANK AND RETURN ALONG R34, PASS ALKANSTRAND BEACH AND ALBORETUM AND PROCEED STRAIGHT TO B-RANK AT EMPANGENI ALONG THE SAME ROUTE. FROM B-RANK IN EMPANGENI ALONG TANNER ROAD, TURN RIGHT INTO R102, AT MTUNZINI GARAGE 12.14 TURN LEFT INTO ROAD 297 AND TURN RIGHT INTO AND PROCEED WITH N2 TO JOIN M4 BALLITO OR MOUNT EDGECOMBE ON RAMP AND PROCEED TO DURBAN TURN RIGHT INTO ARGYLE ROAD AND TURN LEFT TO UMGENI ROAD (R102), TURN RIGHT INTO LEOPOLD STREET AND PROCEED TO WARWICK AVENUE AND OFF-LOAD, PROCEED WITH WARWICK AVENUE, RIGHT INTO ALICE STREET, TURN LEFT INTO OSBORNE ROAD O RANK 35 RETURN FROM OSBORNE ROAD RANK AND TURN RIGHT FIRST AVENUE AND PROCEED WITH RIGHT HAND SIDE INTO STANFORD HILL ROAD. TURN RIGHT TO ARGYLE ROAD AND PROCEED, TURN LEFT AND JOIN M4 THEN LEFT M4 TO JOIN N2 AND RETURN TO B-RANK ALONG THE SAME ROUTES. 12.15 **B-RANK TO MANGUZA.** FROM B-RANK TAXI RANK IN EMPANGENI TURN RIGHT TO JOIN TANNER ROAD AND PROCEED AND TURN LEFT TO JOIN R34 AT THE ROBOT, TURN RIGHT TO JOIN R102 PROCEED STRAIGHT AND JOIN THE N2 FROM THE SOUTH PROCEED ALONG N2 AND TURN RIGHT TO JOIN P522/1 TO BHAMBANANA, TURN RIGHT TO JOIN P522/2 TO PHELANDABA ON THE CHELE TO JOIN R22 FROM MBAZWANA AND PROCEED ALONG R22 TO MANGUZA TAXI RANK WE RETURN WITH R22 VIA MBAZWANA, HLUHLUWE AND JOIN N2 STRAIGHT WITH THE SAME ROUTE. 12.16 **B-RANK TO MANGUZA** FROM B-RANK TAXI RANK IN EMPANGENI TURN RIGHT TO JOIN TANNER ROAD AND PROCEED AND TURN LEFT TO JOIN R34 AT THE ROBOT, TURN RIGHT TO JOIN R102 PROCEED STRAIGHT AND JOIN THE N2 FROM THE SOUTH PROCEED ALONG N2 AND TURN RIGHT TO JOIN P522/1 TO BHAMBANANA, TURN RIGHT TO JOIN P522/2 TO PHELANDABA ON THE CHELE TO JOIN R22 FROM MBAZWANA AND PROCEED ALONG R22 TO MANGUZA TAXI RANK WE RETURN WITH R22 VIA MBAZWANA, HLUHLUWE AND JOIN N2 STRAIGHT WITH THE SAME ROUTE.

			<b>transport</b> Department: Transport Province of KwaZulu-Natal			GAZETTE LGKZNG71-2018-JAN REGION: ALL
1)	Ар	plication N	lumber: APP0094930	2)	Gazette Number: LG	KZNG71-2018-JAN
3)	ID	NO. 42011	N SHANDU 85521085 DUKUDUKU TAXI ASSOCIATION	4)	Applicant Address: P O BOX 9087 ST LUCIA 3936	
5)		isting Lice NO. 56052	nce Holder: N SHANDU 20822085	6)	Existing Licence Hol PO BOX 9087 ST LUCIA	der Address:
					3960	
7)		<b>pe of appli</b> PERATING	cation: DECEASED TRANSFER AND NEW LICENCE	8)	Operating Licence N	umber: LKNKZN0124343
9)	Ve	hicle Type	: MINIBUS	10)	1 X 13 (SEATED) + 0	(STANDING)
11)	Re	gion: UMK	HANYAKUDE			
12.1	<ul> <li>ROUTE 1. Dukuduku North (Khula Village) to St. Lucia</li> <li>Depart from Dukuduku North (Khula Village) pick up and drop off at KwaNtombela, KwaMsimango, KwaHlumizingwe, KwaDube, KwaXaba, Edibheni, KwaNkosi, KwaMbokazi, KwaSangweni, KwaNgculaza, KwaNtuli, KwaMkhwebezi. Turn left into R618. Drop off and pick-up at KwaMkhwanazi, White City, Ndonyana, KwaNdaba, KwaSithole, ePower, Thawuleni to St. Lucia Taxi Rank and return the forward route in reverse.</li> </ul>					weni, KwaNgculaza, i, White City, Ndonyana,
12.2	<ul> <li>ROUTE 2. Dukuduku North (Khula Village) to Monzi</li> <li>Depart from Dukuduku North (Khula Village) pick up and drop off at KwaNtombela, KwaMsimango, KwaHlumizingwe, KwaDube, KwaXaba, Edibheni, KwaNkosi, KwaMbokazi, KwaSangweni, KwaNgculaza, KwaNtuli, KwaMkhwebezi. Turn left into R618 then into Khayelisha, Ntokozweni, Gawuza, B86,22, Ezinyameni, eMagwababeni, E19, Checkers, Monzi Clinic, from Clinic to Dukuduku, Ressetlement and back to Monzi Road, turn left at eSlangeni and return the forward route in reverse.</li> </ul>					
12.3		Depart fror KwaTheml Checkers,	North (Khula Village) to Matubatuba m KwaNkuzi pick up and drop off at KwaNkun ba and turn left into R618, Ntokozweni, Gawuz eCrosini, Natal Timber, Safcol, 121, KwaLahlu ig the forward route in reverse.	za, B86	6, e22, Enyamazaneni,	Mgqwabagqwabeni, e19,

			<b>transport</b> Department: Transport Province of KwaZulu-Natal			GAZETTE LGKZNG71-2018-JAN REGION: ALL
1)	Ар	plication N	lumber: APP0094961	2)	Gazette Number: LG	KZNG71-2018-JAN
3)	ID I	plicant: TN NO. 85031 sociation:		4)	Applicant Address: P O BOX 10045 ESHOWE 3815	
5)		isting Lice NO. 48110	nce Holder: BN GAZU 65255081	6)	Existing Licence Hol P O BOX 10045 ESHOWE 3815	der Address:
7)		p <b>e of appli</b> ERATING	cation: DECEASED TRANSFER AND NEW LICENCE	8)	Operating Licence N	umber: LKNKZN0110670
9)	Ve	hicle Type	: MINIBUS	10)	1 X 14 (SEATED) + 0	(STANDING)
11)	Re	gion: UTH	UNGULU			
12.1		ROUTE 1. ESHOWE	TO DURBAN			
	From Eshowe Taxi Rank (No.47) Main Road turn right to John Roass Highway to R66, turn right pass Gingindlovu to Dokodweni Plaza, N2 Freeway straight to Mvoti Plaza proceed					
		Here we us	se two ways (drop passengers)			
		First Way:	turn left to Ballito M17 to M4			
		Second Wa	ay: proceed N2 to Tongaat Plaza pass and tur	n left f	o M80, pass Gateway t	o M4
		Two ways	come together to M4 pass Virginia Airport proc	ceed a	llong M4.	
		Turn right t	to Argyle Road to Mngeni Road turn left drop p	basser	ngers to Durban Station	
			Ingeni Road, turn right to Leopard Street drop et to Mngeni Road to Durban Long Distance Ta			
		Return use	e same as per forward journey			
12.2	2	ROUTE 2. ESHOWE	TO JOHANNESBURG			
	From Eshowe Taxi Rank (no.47) turn left to Osborn Road turn right to Kangela Street, turn left join R66, pass Nkwaleni proceed R66, proceed R66 to Ndundulu Mountain pass Melmoth, turn R34 to Vryheid drop passengers, proceed pass Utrecht set down passengers in Newcastle go straight to (T-junction) turn right to N11, Volksrust turn left to R543, Standerton proceed, Turn right to R23 Hidlerburg pass Greylenstand and Balfour turn right to N3 Freeway, proceed and turn right Rissik Street, turn right Develous, proceed to Sizwe Taxi Rank, return along the same route					
		Set down	and pick –up passengers			
12.3		ROUTE 3. ESHOWE	TO EMPANGENI			
	<ul> <li>ESHOWE TO EMPANGENI</li> <li>Eshowe Taxi Rank (no.47), turn left Osborn Road, turn right to Kangela Street, turn left join R66, cross Umlalazi Bridge, proceed R66, turn rightto P230, turn right to P230 TO Nqoleni to Mhlathuze Bridge join R34 OR R66, pass Nkwaleni, turn right to R34 proceed, drop all the way to Empangeni Town Main Road, turn left to Biyela Road, turn right to Byrne Street, turn right O.K. Rank, drop passengers pick some passengers, turn back to Byrne Street, to Biyela Road to Empangeni Taxi Rank (A.Rank), return use same as per forward journey, drop passengers all along the way R34 to R66 to Eshowe</li> </ul>				idge join R34 OR R66, pass turn left to Biyela Road, turn rn back to Byrne Street, to	

		<b>transport</b> Department: Transport Province of KwaZulu-Natal		GAZETTE LGKZNG71-2018-JAN REGION: ALL
12.4	From Esho	TO GINGINDLOVU owe Taxi Rank (No.47) Main R	oad, turn right to John Ross Highway to F urn use the same as per forward journey,	
12.5	From Esho Gingindlov Sundumbil	TO MANDINI owe Taxi Rank (No.47) Main R /u, turn right R102, turn right P	oad, turn right to John Roass Highway to 224, pass Amatikulu Mill, pass Inyoni, pas nbili Taxi Rank, return use the same as p	ss Isithebe Industrial Area, enter
12.6	From Esho Nkwaleni p	TO MELMOTH owe Taxi Rank (no.47) to Main proceed R66,drop passengers	Road to Osborn Road, turn right to Kang all the way R66,turn right to Victoria Stre per forward journey,drop passengers all	et,to enter Melmoth Town,turn
12.7	From Esho Nkwaleni p passenger 7.2 ESHOWE From Esho	TO NKANDLA owe Taxi Rank (no.47),turn left proceed R66,pass melmoth To rs),return use same as forward TO NKANDLA (2) owe Taxi Rank (no.47) to Main	to Osborn Road,turn right to Kangela Str wn and turn right to R68,straight to Nkand journey. Road to Osborn Road, turn left to Kange Idla Taxi Rank, pick passengers, return u	dla taxi Rank (pick up la Street, to P50-1 pass
12.8	From Esho Nkwaleni p some pass	TO NONGOMA owe Taxi Rank (no.47), turn lef proceed R66, proceed R66 to I	t to Osborne Road, turn right to Kangela S Vdundulu Mountain, pass Melmoth, proce eed to Nongoma Taxi Rank, return from N	ed R66, turn right to Ulundi drop
12.9	From Esho turn right F	TO STANGER owe Taxi Rank (no.47) Main Re R102, proceed to New Guelder kuza Taxi Rank, pick up passe	oad, turn right to John Ross Highway to R land to Stanger, turn right to R74, turn lef ngers, return use the same as per forward	t to King Shaka Road, turn right

	transport         Department:         Transport         Province of KwaZulu-Natal	GAZETTE LGKZNG71-2018-JAN REGION: ALL
12.10	ROUTE 10. ESHOWE TO MBONGOLWANE From Eshowe Taxi Rank (no.47) to Main Road, turn left to Osborn Road, turn right to Ntumeni, turn left to P218, proceed to Mbongolwane Hospital and Mbongolwane Pol same route as per forward journey and drop passengers	
12.11	ROUTE 11. ESHOWE TO ZIQWAQWENI From Eshowe Taxi Rank (no.47) to Main Road to Osborn Road, turn right to Kangela cross Umlalazi Bridge and turn left to Iziqwaqweni Area, return using the same as pe passengers all the way to Eshowe	
12.12	ROUTE 12. ESHOWE TO LINDELA From Eshowe Taxi Rank (no.47) to Main Road to Osborn Road, turn left to Kangela Ntumeni proceed P50-1 Nkandla way, turn left to P15 Lindela Area, return using the journey, drop passengers all the way to Eshowe	

			<b>transport</b> Department: Transport Province of KwaZulu-Natal			GAZETTE LGKZNG71-2018-JAN REGION: ALL
1)	Ар	plication N	Number: APP0095036	2)	Gazette Number: LGk	(ZNG71-2018-JAN
3)	ĪD	<b>NO.</b> 73121	MHLONGO 25382087 ESIKHAWINI TAXI ASSOCIATION	4)	Applicant Address: PO BOX 2398 ESIKHAWINI, EMPAN KWA ZULU NATAL	GENI
					4037	
5)			nce Holder: NOT APPLICABLE APPLICABLE	6)	Existing Licence Hold NOT APPLICABLE	der Address:
7)	Ту	pe of appli	cation: NEW OPERATING LICENCE	8)	Operating Licence No	umber: LKNKZN0125555
9)	Ve	hicle Type	: MINIBUS TAXI	10)	1 X 9-16 (SEATED) +	0 (STANDING)
11)		gion: UTH				
12.1		ROUTE 1. ESIKHAW	INI TO RICHARDSBAY			
		carry straig	khawini Taxi Rank, turn left into Mthomboni Ro ght down the B10 (P106), past Madlankala, tur terial carry straight into Bullion Boulevard, ther route	n right	into R34 (John Ross Pa	arkway), turn left West
12.2	2 ROUTE 2. ESIKHAWINI TO RICHARDSBAY via Alton Depart Esikhawini Rank, left into Mthomboni Road, right into Mdlebe Mpuma (east), into Meloni (P106), carry straight down the B10 (P106), past Madlankala, turn right into R34 (John Ross Parkway), turn right into Alumina Allee, 100 metres away from the road, off loading at bus stop (Maringini), return back straight across Alumina Allee, off loading at Amalgamated, Engine Garage, Ikhwezi deport Bell, Shell Garage, ZCBF, Dollar Drive, turn right and left into Bullion Boulevard and turn left into Taxi Rank Richardsbay, and return along the same route				y), turn right into Alumina traight across Alumina ZCBF, Dollar Drive, turn	
12.3	ROUTE 3. ESIKHAWINI TO EMPANGENI RAIL Depart Esikhawini Rank, turn left into Mthomboni Road, carry straight into D1567, turn right into N2 (freeway), tur left into R34 (John Ross Parkway), straight into Tanner Road, off loading at Kentucky, Post Office, Emric Motors and turn left into B Rank, off loading then turn into Main Road, turn left and right Grantham Highway, back into R34, turn right into Maxwell Street, then left into Lot 63 Taxi Rank, turn right into N2 (Ngoya x Roads) straight to Empangni Circle, left into Tanner Road, then right into B-Rank, turn right into Tanner Road, turn left into R34, right into Maxwell Street, left into Lot 63, taxi rank Empangeni and return along the same route				Post Office, Emric Motors nam Highway, back into goya x Roads) straight to oad, turn left into R34, right	
12.4	ROUTE 4. ESIKHAWINI TO EMPANGENI LOT 63 Depart Esikhawini Rank, turn left into Mthomboni Road, straight into D1567, turn right into N2, left into R34 (John Ross Parkway), straight into Main Road, off loading at Speedy, turn left into President Swart Avenue, off loading at Central Park, Total Garage, turn right into Maxwell Street, then left into Lot 63 Taxi Rank Empangeni and return along the same route					
12.5		Depart Esi D887 to M right into F	INI (MPEMBENI) TO RICHARDSBAY khawini Taxi Rank, turn right into Mthomboni F pembeni (Lexon tea room), turn back along D8 34 (John Ross Parkway), turn left into West C xi City Rank Richardsbay, along the same rou	387, st entral	raight down the B10 (P	106), past Madlankala, turn

	<b>transport</b> Department:         Transport         Province of KwaZulu-Natal	GAZETTE LGKZNG71-2018-JAN REGION: ALL
12.6	ROUTE 6. ESIKHAWINI (PORT DUNFORD) TO EMPANGENI Depart Esikhawini Rank to Port Dunford, along D537 to kwaMoli tea room and turn b D1597, straight to Masongo X Roads, turn left into Mdlebe Mpuma, right into Meloni i the B10 (P106), past Madlankal, turn left into R34 (John Ross Parkway), turn left into Kentucky, Post Office, Emric Motors, left into B-Rank, back into Main Road, left and i turn right into Maxwell Street, then left into Lot 63 Taxi Rank Empangni, and return al	(P106), carry straight down Tanner Road, offloading at right into Grantam Highway,
12.7	ROUTE 7. ESIKHAWINI TO DURBAN Depart Esikhawini Rank, carry straight into D1567, turn left into N2 Freeway, carry or Argyle Road, turn left into Umgeni Road, turn right into Leopold Street, off loading at to Market Street, off loading at Berea New Market Durban, return along the same rou	Durban Station, carry straight
12.8	ROUTE 00 CONDITIONS:	
	1.PASSENGERS MAY BE PICKED UP AND/OR SET DOWN ONLY AT DESIGNATI TAXI RANK OR TAXI STOP, WHICH SHALL EXCLUDE BUS STOPS.	ED
	2.ENTRY OR RANKING ON PRIVATE PROPERTY IS NOT PERMITTED WITHOUT WRITTEN PERMISSION OF THE LANDLORD, A COPY OF WHICH MUST BE SUPPLIED TO THE BOARD.	г
	3.WITHOUT HAVING ENTERED INTO AN AGREEMENT WITH OTHER OPERATO ON A COMMON ROUTE, AS CONTEMPLATED BY SECTION 88(2)(B) OF ACT 22 OF 2000, THE PICKING UP OR SETTING DOWN OF PASSENGERS ON SUCH ROUTE IS NOT PERMITTED. A COPY OF SUCH AGREEMENT MUST BE SUPPLIED TO THE BOARD.	
	4.AT RANKS, WHETHER ON – STREET OR OFF – STREET, ONLY THE TAXIS THAT CAN BE ACCOMODATED IN THE DEMARCATED AREA MAY OCCUPY TH RANK, EXCESS VEHICLES MUST HOLD ELSEWHERE AT DESIGNATED HOLDING AREAS.	ΗE
	5.RANK PERMITS OR LETTERS OF AUTHORITY MUST BE PRODUCED IN RESPECT OF ALL RANKS IN MUNICIPAL AREAS, IN PARTICULAR MAJOR TOWNS AND CITIES AND IN PARTICULAR INTER-PROVINCIAL DESTINATIONS.	
	6.THE ALLOCATION OF ANY ROUTE OR PORTION OF A ROUTE IS SUBJECT TO THE CONDITION THAT IT HAS BEEN APPROVED AND ALLOCATED IN GOOD FAITH AND THAT SUCH ROUTE WILL BE INVALID SHOULD IT TRANSPIRE THAT THE ROUTE OR PORTION THEREOF WILL, OR HAS CAUSED CONFLICT DUE TO IT HAVING BEEN APPROVED BASED ON INCORRECT OR FALSE INFORMATION SUPPLIED TO THE BOARD OR AS A RESULT OF AN ERROR. IN SUCH INSTANCE THE OPERATING LICENCE MUST BE RETURNED TO THE BOARD FOR CORRECTION.	
	7.THE VEHICLE MUST BE COVERED BY MOTOR VEHICLE INSURANCE AS WEI AS PERSONAL LIABILITY INSURANCE	LL
	7.THE VEHICLE MUST BE COVERED BY MOTOR VEHICLE INSURANCE AS WEI	LL

			<b>transport</b> Department: Transport			GAZETTE LGKZNG71-2018-JAN
~	CALO SURGER		Province of KwaZulu-Natal			REGION: ALL
1)	Ар	plication N	Number: APP0095075	2)	Gazette Number: LG	KZNG71-2018-JAN
3)	ID I	plicant: M NO. 52053 sociation:	ZIBANI 15259085 ESIKHAWINI TAXI ASSOCIATION	4)	Applicant Address: PO BOX 7334 EMPANGENI RAIL 3880	
5)			nce Holder: NOT APPLICABLE APPLICABLE	6)	Existing Licence Hol NOT APPLICABLE	der Address:
7)	Тур	oe of appli	cation: NEW OPERATING LICENCE	8)	Operating Licence N	umber: LKNKZN018366
9)	Vel	hicle Type	: MINIBUS	10)	1 X 15 (SEATED) + 0	(STANDING)
		gion: UTH				
12.1		ROUTE 1. ESIKHAW	INI TO RICHARDSBAY			
	Depart Esikhawini Taxi Rank, turn left into Mthomboni Road, right into Mdlebe Mpuma (east), into Meloni (P106) carry straight down the B10 (P106), past Madlankala, turn right into R34 (John Ross Parkway), turn left West Central Arterial carry straight into Bullion Boulevard, then turn left into Taxi City Rank Richardsbay, return along the same route					
12.2	<ul> <li>ROUTE 2.</li> <li>ESIKHAWINI TO RICHARDSBAY via Alton Depart Esikhawini Rank, left into Mthomboni Road, right into Mdlebe Mpuma (east), into Meloni (P106), carry straight down the B10 (P106), past Madlankala, turn right into R34 (John Ross Parkway), turn right into Alumina Allee, 100 metres away from the road, off loading at bus stop (Maringini), return back straight across Alumina Allee, off loading at Amalgamated, Engine Garage, Ikhwezi deport Bell, Shell Garage, ZCBF, Dollar Drive, turn right and left into Bullion Boulevard and turn left into Taxi Rank Richardsbay, and return along the same route</li> </ul>				ay), turn right into Alumina straight across Alumina ZCBF, Dollar Drive, turn	
12.3	<ul> <li>ROUTE 3. ESIKHAWINI TO EMPANGENI RAIL Depart Esikhawini Rank, turn left into Mthomboni Road, carry straight into D1567, turn right into N2 (freeway), tur left into R34 (John Ross Parkway), straight into Tanner Road, off loading at Kentucky, Post Office, Emric Motors and turn left into B Rank, off loading then turn into Main Road, turn left and right Grantham Highway, back into R34, turn right into Maxwell Street, then left into Lot 63 Taxi Rank, turn right into N2 (Ngoya x Roads) straight to Empangni Circle, left into Tanner Road, then right into B-Rank, turn right into Tanner Road, turn left into R34, righ into Maxwell Street, left into Lot 63, taxi rank Empangeni and return along the same route</li> </ul>				Post Office, Emric Motors ham Highway, back into goya x Roads) straight to Road, turn left into R34, right	
12.4	ROUTE 4. ESIKHAWINI TO EMPANGENI LOT 63 Depart Esikhawini Rank, turn left into Mthomboni Road, straight into D1567, turn right into N2, left into R34 (John Ross Parkway), straight into Main Road, off loading at Speedy, turn left into President Swart Avenue, off loading at Central Park, Total Garage, turn right into Maxwell Street, then left into Lot 63 Taxi Rank Empangeni and return along the same route					
12.5		Depart Esi D887 to M right into R	INI (MPEMBENI) TO RICHARDSBAY khawini Taxi Rank, turn right into Mthomboni F pembeni (Lexon tea room), turn back along D8 34 (John Ross Parkway), turn left into West C xi City Rank Richardsbay, along the same rou	887, st entral	raight down the B10 (P	106), past Madlankala, turn

	transport         Department:         Transport         Province of KwaZulu-Natal	<b>GAZETTE</b> LGKZNG71-2018-JAN REGION: ALL
12.6	ROUTE 6. ESIKHAWINI (PORT DUNFORD) TO EMPANGENI Depart Esikhawini Rank to Port Dunford, along D537 to kwaMoli tea room and turn D1597, straight to Masongo X Roads, turn left into Mdlebe Mpuma, right into Melon the B10 (P106), past Madlankal, turn left into R34 (John Ross Parkway), turn left int Kentucky, Post Office, Emric Motors, left into B-Rank, back into Main Road, left and turn right into Maxwell Street, then left into Lot 63 Taxi Rank Empangni, and return a	i (P106), carry straight down to Tanner Road, offloading at I right into Grantam Highway,
12.7	ROUTE 7. ESIKHAWINI TO DURBAN Depart Esikhawini Rank, carry straight into D1567, turn left into N2 Freeway, carry of Argyle Road, turn left into Umgeni Road, turn right into Leopold Street, off loading a to Market Street, off loading at Berea New Market Durban, return along the same ro	t Durban Station, carry straight
12.8	ROUTE 00 CONDITIONS:	
	1.PASSENGERS MAY BE PICKED UP AND/OR SET DOWN ONLY AT DESIGNATION TAXI RANK OR TAXI STOP, WHICH SHALL EXCLUDE BUS STOPS.	TED
	2.ENTRY OR RANKING ON PRIVATE PROPERTY IS NOT PERMITTED WITHOU WRITTEN PERMISSION OF THE LANDLORD, A COPY OF WHICH MUST BE SUPPLIED TO THE BOARD.	Т
	3.WITHOUT HAVING ENTERED INTO AN AGREEMENT WITH OTHER OPERATO ON A COMMON ROUTE, AS CONTEMPLATED BY SECTION 88(2)(B) OF ACT 22 OF 2000, THE PICKING UP OR SETTING DOWN OF PASSENGERS ON SUCH ROUTE IS NOT PERMITTED. A COPY OF SUCH AGREEMENT MUST BI SUPPLIED TO THE BOARD.	
	4.AT RANKS, WHETHER ON – STREET OR OFF – STREET, ONLY THE TAXIS THAT CAN BE ACCOMODATED IN THE DEMARCATED AREA MAY OCCUPY T RANK, EXCESS VEHICLES MUST HOLD ELSEWHERE AT DESIGNATED HOLDING AREAS.	ΓHE
	5.RANK PERMITS OR LETTERS OF AUTHORITY MUST BE PRODUCED IN RESPECT OF ALL RANKS IN MUNICIPAL AREAS, IN PARTICULAR MAJOR TOWNS AND CITIES AND IN PARTICULAR INTER-PROVINCIAL DESTINATIONS.	
	6.THE ALLOCATION OF ANY ROUTE OR PORTION OF A ROUTE IS SUBJECT TO THE CONDITION THAT IT HAS BEEN APPROVED AND ALLOCATED IN GOOD FAITH AND THAT SUCH ROUTE WILL BE INVALID SHOULD IT TRANSPIRE THAT THE ROUTE OR PORTION THEREOF WILL, OR HAS CAUSED CONFLICT DUE TO IT HAVING BEEN APPROVED BASED ON INCORRECT OR FALSE INFORMATION SUPPLIED TO THE BOARD OR AS A RESULT OF AN ERROR. IN SUCH INSTANCE THE OPERATING LICENCE MUST BE RETURNED TO THE BOARD FOR CORRECTION.	
	7.THE VEHICLE MUST BE COVERED BY MOTOR VEHICLE INSURANCE AS WE AS PERSONAL LIABILITY INSURANCE	ELL

			transport			GAZETTE
Q	Carlos and Carlos		Department: Transport <b>Province of KwaZulu-Natal</b>			LGKZNG71-2018-JAN REGION: ALL
1)	Арр	lication N	lumber: APP0095097	2)	Gazette Number: LG	KZNG71-2018-JAN
3)	ID N		I SIBIYA 16486087 ESIKHAWINI TAXI ASSOCIATION	4)	Applicant Address: PO BOX 40864 RICHARDS BAY 3900	
5)	Exis ID N	ting Lice O. NOT A	nce Holder: NOT APPLICABLE PPLICABLE	6)	Existing Licence Hol NOT APPLICABLE	der Address:
7)	Туре	e of appli	cation: NEW OPERATING LICENCE	8)	Operating Licence N	umber: LKNKZN018638
9)	Vehi	icle Type	: MINIBUS TAXI	10)	1 X 9-16 (SEATED) +	0 (STANDING)
11)	1) Region: UTHUNGULU					
12.1	E		INI TO RICHARDSBAY			
	Depart Esikhawini Taxi Rank, turn left into Mthomboni Road, right into Mdlebe Mpuma (east), into Meloni (P106) carry straight down the B10 (P106), past Madlankala, turn right into R34 (John Ross Parkway), turn left West Central Arterial carry straight into Bullion Boulevard, then turn left into Taxi City Rank Richardsbay, return along the same route				arkway), turn left West	
12.2	.2 ROUTE 2. ESIKHAWINI TO RICHARDSBAY via Alton Depart Esikhawini Rank, left into Mthomboni Road, right into Mdlebe Mpuma (east), into Meloni (P106), carry straight down the B10 (P106), past Madlankala, turn right into R34 (John Ross Parkway), turn right into Alumina Allee, 100 metres away from the road, off loading at bus stop (Maringini), return back straight across Alumina Allee, off loading at Amalgamated, Engine Garage, Ikhwezi deport Bell, Shell Garage, ZCBF, Dollar Drive, turn right and left into Bullion Boulevard and turn left into Taxi Rank Richardsbay, and return along the same route				ay), turn right into Alumina straight across Alumina ZCBF, Dollar Drive, turn	
12.3	E D le a R E	Depart Esi eft into R3 ind turn le R34, turn r Empangni	INI TO EMPANGENI RAIL khawini Rank, turn left into Mthomboni Road, q 4 (John Ross Parkway), straight into Tanner F ft into B Rank, off loading then turn into Main F ight into Maxwell Street, then left into Lot 63 T Circle, left into Tanner Road, then right into B ell Street, left into Lot 63, taxi rank Empangeni	Road, o Road, axi Ra Rank,	off loading at Kentucky, turn left and right Grant nk, turn right into N2 (N turn right into Tanner F	Post Office, Emric Motors ham Highway, back into Igoya x Roads) straight to Road, turn left into R34, right
12.4	E C R a	Depart Esi Ross Park It Central	INI TO EMPANGENI LOT 63 khawini Rank, turn left into Mthomboni Road, s way), straight into Main Road, off loading at Sp Park, Total Garage, turn right into Maxwell Str same route	beedy,	turn left into President	Swart Avenue, off loading
12.5	E D ri	Depart Esi 0887 to M ight into R	INI (MPEMBENI) TO RICHARDSBAY khawini Taxi Rank, turn right into Mthomboni F pembeni (Lexon tea room), turn back along D8 34 (John Ross Parkway), turn left into West C xi City Rank Richardsbay, along the same rou	387, st entral	raight down the B10 (P	106), past Madlankala, turn

	<b>transport</b> Department:         Transport         Province of KwaZulu-Natal	GAZETTE LGKZNG71-2018-JAN REGION: ALL
12.6	ROUTE 6. ESIKHAWINI (PORT DUNFORD) TO EMPANGENI Depart Esikhawini Rank to Port Dunford, along D537 to kwaMoli tea room and turn D1597, straight to Masongo X Roads, turn left into Mdlebe Mpuma, right into Meloni the B10 (P106), past Madlankal, turn left into R34 (John Ross Parkway), turn left into Kentucky, Post Office, Emric Motors, left into B-Rank, back into Main Road, left and turn right into Maxwell Street, then left into Lot 63 Taxi Rank Empangni, and return a	i (P106), carry straight down to Tanner Road, offloading at I right into Grantam Highway,
12.7	ROUTE 7. ESIKHAWINI TO DURBAN Depart Esikhawini Rank, carry straight into D1567, turn left into N2 Freeway, carry of Argyle Road, turn left into Umgeni Road, turn right into Leopold Street, off loading a to Market Street, off loading at Berea New Market Durban, return along the same ro	t Durban Station, carry straight
12.8	ROUTE 00 CONDITIONS:	
	1.PASSENGERS MAY BE PICKED UP AND/OR SET DOWN ONLY AT DESIGNATION TAXI RANK OR TAXI STOP, WHICH SHALL EXCLUDE BUS STOPS.	TED
	2.ENTRY OR RANKING ON PRIVATE PROPERTY IS NOT PERMITTED WITHOU WRITTEN PERMISSION OF THE LANDLORD, A COPY OF WHICH MUST BE SUPPLIED TO THE BOARD.	IT
	3.WITHOUT HAVING ENTERED INTO AN AGREEMENT WITH OTHER OPERATO ON A COMMON ROUTE, AS CONTEMPLATED BY SECTION 88(2)(B) OF ACT 22 OF 2000, THE PICKING UP OR SETTING DOWN OF PASSENGERS ON SUCH ROUTE IS NOT PERMITTED. A COPY OF SUCH AGREEMENT MUST BE SUPPLIED TO THE BOARD.	
	4.AT RANKS, WHETHER ON – STREET OR OFF – STREET, ONLY THE TAXIS THAT CAN BE ACCOMODATED IN THE DEMARCATED AREA MAY OCCUPY T RANK, EXCESS VEHICLES MUST HOLD ELSEWHERE AT DESIGNATED HOLDING AREAS.	THE
	5.RANK PERMITS OR LETTERS OF AUTHORITY MUST BE PRODUCED IN RESPECT OF ALL RANKS IN MUNICIPAL AREAS, IN PARTICULAR MAJOR TOWNS AND CITIES AND IN PARTICULAR INTER-PROVINCIAL DESTINATIONS.	
	6.THE ALLOCATION OF ANY ROUTE OR PORTION OF A ROUTE IS SUBJECT TO THE CONDITION THAT IT HAS BEEN APPROVED AND ALLOCATED IN GOOD FAITH AND THAT SUCH ROUTE WILL BE INVALID SHOULD IT TRANSPIRE THAT THE ROUTE OR PORTION THEREOF WILL, OR HAS CAUSED CONFLICT DUE TO IT HAVING BEEN APPROVED BASED ON INCORRECT OR FALSE INFORMATION SUPPLIED TO THE BOARD OR AS A RESULT OF AN ERROR. IN SUCH INSTANCE THE OPERATING LICENCE MUST BE RETURNED TO THE BOARD FOR CORRECTION.	
	7.THE VEHICLE MUST BE COVERED BY MOTOR VEHICLE INSURANCE AS WE AS PERSONAL LIABILITY INSURANCE	ELL

			<b>transport</b> Department: Transport <b>Province of KwaZulu-Natal</b>		<b>GAZETTE</b> LGKZNG71-2018-JAN REGION: ALL	
1)	Applica	tion	Number: APP0095135	2)	Gazette Number: LGKZNG71-2018-JAN	
3)	ID NO.	53040	W SANGWENI 015350086 : BABANANGO TAXI ASSOCIATION	4)	Applicant Address: P O BOX 55 BABANANGO 3850	
5)			ence Holder: NOT APPLICABLE APPLICABLE	6)	Existing Licence Holder Address: NOT APPLICABLE	
7)	Type of	appl	ication: NEW OPERATING LICENCE	8)	Operating Licence Number: LKNKZN017085	
9)	Vehicle	Туре	: MINIBUS TAXI	10)	1 X 9-16 (SEATED) + 0 (STANDING)	
11)	Region	: ZUL	ULAND			
12.1	Fron	n Bab	Empangeni anango Taxi Rank along P250 of,R34 adjoin F n to Babanango along the same route.	R66 tur	n left into 230 and proceed to Empangeni A-Rank	
12.2	Fron	n Bab	oundee anango Taxi Rank along P250 becoming R68 axi Rank and return along the same route.	to Nqu	uthu,R68 which joins with R33 and proceed to	
12.3	From	Route 3 Mandini From Babanango Taxi Rank along R34 joining with R66 through Eshowe, Gingindlovu becoming R102 onto P4 to Mandini Taxi Rank and return along the same route.				
12.4	Route 4 Pinetown From Babanango Taxi Rank,along R34 to its juction with R66 through Eashowe,Gingindlovu on R102 becomin M41,left onto N2 right onto N3 at Spagetti Juction,left M13,right Old Main Road,right Moodie Street,right Hill Str Taxi Rank and return along the same route.					
12.5	Fron	n Bab	lkandla anango Taxi Rank,along R34 to join with P22 axi Rank and return along the same route.	5 along	9 P225 to R68,P226 to its junction with P50 to	
12.6	Fron	ו Bab	′ryheid anango Taxi Rank,along P573 to R34 North,F echt Street,Mason Street to rank and return al		34/3,Vryheid Plaza Rank Stretch Screscent,Market e same route.	
12.7			lelmoth anango Taxi Rank.along P573 to R34 South t	o Melm	noth Taxi Rank and return along the same route.	
12.8	Rout Fron its ju	From Babanango Taxi Rank,along P573 to R34 South to Melmoth Taxi Rank and return along the same route.         Route 8 Mahlabathini         From Babanango Taxi Rank,along P573 to R34 to join junction with P301 into Ulundi and proceed onto P52/1 to its junction with P244/-1 to Mahlabathini and return along the same route either direct from Ulundi or from Mahlabathini.				
12.9	Fron	n Bab	lquthu anango Taxi Rank,along Road P573,R34 Sou ng the same route.	th,P25	0 becoming R68 along R68 direct to Nquthu and	
12.1	Fron Nort Harr	n Bab h,Voll ow R		11 with	podriver,Utrecht joining the N11 In the N3 coming in past Heidelberg,M2 off-ramp to et Rank and return along the same route in the	
12.1	1 Rout	te 10.	2)			
	right	into t		, bypas	into and along the R34, bypass Utrecht, Newcastle, ss Heidelberg to M2 to Harrow Road, to Bree Street	

	transport         Department:         Transport         Province of KwaZulu-Natal	GAZETTE LGKZNG71-2018-JAN REGION: ALL
12.12	Route 11 Durban	
	From Babanango Taxi Rank along Road P573, R34 South to R66 past Melmoth, E N2, N2 to Ballitoville glide-off.	Showe, Gingindlovu onto the
	ALTERNATIVE:	
	<ul> <li>11.1. N2, left M41,left M4, Prince Alfred Street, right Ordnance Road, right Albert S Centre and return along the same route.</li> <li>11.2. N2, left P445, right M4 as above.</li> <li>11.3. N2, left N3,left Old Dutch Road, becoming Alice Street, left Albert Street into and return along the same route.</li> </ul>	
12.13	Route 0 CONDITIONS:	
	<ol> <li>PASSENGERS MAY BE PICKED UP AND /OR SET DOWN ONLY AT DESIGNATED TAXI RANKS OR TAXI STOPS, WHICH SHALL EXCLUDE BUS STOPS.</li> <li>ON THE INBOUND TRIP TO PINETOWN, DURBAN AND JOHANNESBURG, I PASSENGERS MAY BE PICKED UP EN ROUTE FROM LEAVING BABANANG UNTIL REACHING THE DESTINATION TAXI RANK.</li> <li>ON THE RETURN TRIP TO BABANANGO, NO PASSENGERS MAY BE SET DOWN UNTIL REACHING BABANANGO TAXI RANK.</li> <li>ENTRY OR RANKING ON PRIVATE PROPERTY IS NOT PERMITTED WITHO THE WRITTEN PERMISSIONOF THE LANDLORD, A COPY OF WHICH MUST BE SUPPLIED TO THE BOARD.</li> <li>WITHOUT HAVING ENTERED INTO AN AGREEMENT WITH OTHER OPERA ON A COMMON ROUTE AS CONTEMPLATED BY SECTION 88(2)(B) OF ACT 22 OF 2000, THE PICKING UP OR SETTING DOWN OF PASSENGERS ON SUCH ROUTE ARE NOT PERMITTED.A COPY OF SUCH AGREEMENT MUS SUPPLIED TO THE BOARD.</li> <li>RANK PERMITS ISSUED BY THE RESPECTIVE MUNICIPAL AUTHORITIES MUST BE OBTAINED AND PRODUCED IN RESPECT OF ALL LONG DISTAN DESTINATIONS SUCH AS EMPANGENI, VRYHEID, PINETOWN, DURBAN AN JOHANNESBURG.</li> <li>The allocation of any route or portion of a route is subject to the condition that it has been approved and allocated in good faith and that such route will be invalid should it transpire that the route or portion thereof will, or has caused conflict due to having been approved based on incorrect or false information supplied to the Board or as a result of an error. In such instance the operating licence must be returned to the Board for correction.</li> </ol>	NO GO, DUT r ATORS r ST BE CE

	<b>transport</b> Department:         Transport         Province of KwaZulu-Natal			GAZETTE LGKZNG71-2018-JAN REGION: ALL	
1) Aj	pplication Number: APP0095194	2)	Gazette Number: LG	KZNG71-2018-JAN	
Í	pplicant: MR MBATHA NO. 7003045514087 ssociation: DUKUDUKU TAXI ASSOCIATION	4)	Applicant Address: BOX 3571 MTUBATUBA		
5) Existing Licence Holder: NOT APPLICABLE ID NO. NOT APPLICABLE			3935 <b>Existing Licence Ho</b> l NOT APPLICABLE	der Address:	
7) Ty	pe of application: NEW OPERATING LICENCE	8)	Operating Licence N	umber: NOTAVAILABLE	
9) Ve	ehicle Type: MINIBUS	10)	1 X 15 (SEATED) + 0	(STANDING)	
11) Re	egion: UMKHANYAKUDE				
12.1	FROM OGENGELE RESERVE AT MTUBATUBA TO PASS PIET RETIEF PASS ERMELO PASS BETHAL SOWETO AND RETURN				
12.2	FROM MTUBATUBA VIA PONGOLO, EMMELO, PAS VORSLORUS. AND RETURN				
12.3	FROM DUKUDUKU IN MTUBATUBA VIA PONGOLA, TO JOHANNESBURG- KAGISO AND RETURN.	, PIETRE	TIEF, ERMELO AND S	STANDERTON. STRAIGHT	
12.4	FROM DUKUDUKU PASS MTUBATUBA TO N2, PAS THERE REACH PIETERMARITZBURG AND RETUR	N			
12.5	FROM MTUBATUBA, ONTO R618 VIA MKUZE, PON SOWETO- JOHANNESBURG AND RETURN	gola, f	PIET RETIEF, ERMELO	AND STRAIGHT TO	
12.6	FROM MTUBATUBA PASS HLUHLUWE, MKHUZE, F STRAIGHT TO MORIAH AND RETURN THE SAME F		.O, PIET RETIEF, ARM	STEDON, CAROLINE AND	
12.7	from mtubatuba pass hluhluwe, mkhuze, Pongola, piet the same route	t retief, a	mstedal, caroline, straig	ght to polokwane and return	
12.8	from mtubatuba pass hluhluwe, mkhuze, Pongola, pier Polokwane and return the same route.	t retief, a	rmstedan, caroline, bre	akfast, stokved, mooria in	
12.9	FROM MTUBATUBA AT KWASHIKISHELA VILLAGE STRAIGHT ON TO N2 SOUTH PASS AMAZIMTOTI, I TO GREENVILLE AND RETURN THE SAME ROUTE	MARGA			
12.10	FROM MTUBATUBA PASS HLUHLWE, MKHUZE, PC Polokwane and return the same route.	ONGOLA	, PIET RETIEF, CARO	LINE, BREAkfas to	
12.11	FROM MTUBATUBA PASS HLUHLUWE, PONGOLA, DUSTROOM STRAIGHT TO ORANGE FARM AND R			CAROLINE, BREKFAS,	
12.12	from dukuduku pass mtubatuba, hlabisa, Nongoma an	nd straigh	it to Newcastle, return t	he same route	
12.13	11.FROM KOKSTAD TO OTHER PROVINCES: FREE				
	FROM DOWER STREET (KOKSTAD TAXI RANK) REJOIN MAIN STREET, JOIN HOPE STREET, REJOIN R56 TO UMZIMKULU DROP AND PASS IXOPO, RICHMOND, THORNVILLE JOIN ALEXANDRA ROAD TO COMMERCIAL ROAD IN PIETERMARITZBURG, JOIN N3 DROP AND PASS HOWICK, HARRISMITH, WARDEN TO R103 TO R546 VREDE, PERDEKOP TO STANDERTON THROUGH R50/R546/R547/R25 AND ALONG R547 TO EMBALENHLE TAXI RANK IN MPUMALANGA AND ON RETURN BY THE SAME ROUTE TO KOKSTAD.				
12.14	FROM APPROVED TAXI RANK IN MOOI RIVER TO RETURN.	APPRO\	/ED TAXI RANK IN HL/	ATHIKHULU DIRECT AND	
	FROM MOOI RIVER TAXI RANK KPX 0088 TO P1-7,PROCEED ALONG P19 ALONG P169 TO HLATHIKHU TAXI RANK AND RETURN OFF LOADING AND LOADING ALONG THE ROUTE.				
12.15	CHARTER SERVICE FROM MAHLABATHINI ULUND ONLY. NO PICKING UP OR SETTING DOWN OF PA			HIN KZN PROVINCE	



transport

Department: Transport Province of KwaZulu-Natal GAZETTE LGKZNG71-2018-JAN

REGION: ALL

12.16	FROM KWANKUZI PICK UP AND DROP OFF AT KWANKUNZI, KWAMTHEMBU, KHIPHINKUNZI SCHOOL KWAGAZU, KWATHEMBA AND TURN LEFT INTO R618, NTOKOZWENI, GAWUZA, B86, E22, ENYAMAZANENI, MGQWABAGQWABENI, E19, CHECKERS, ECROSINI, NATAL TIMBER, SAFCOL, 121, KWALAHLUMLENZE, NORDALE THEN INTO MTUBATUBA TAXI RANK AND RETURN ALONG THE FORWARD ROUTE IN REVERSE
12.17	DEPART FROM DUKUDUKU NORTH (KHULA VILLAGE) PICK UP AND DROP OFF AT KWANTOMBELA, KWAMSIMANGO, KWAHLUMIZINGWE, KWADUBE, KWAXABA, EDIBHENI, KWANKOSI, KWAMBOKAZI, KWASANGWENI, KWANGCULAZA, KWANTULI, AND KWAMKHWEBEZI. TURN LEFT INTO R618. DROP OFF AND PICK-UP AT KWAMKHWANAZI, WHITE CITY, NDONYANA, KWANDABA, KWASITHOLE, EPOWER, THAWULENI TO ST. LUCIA TAXI RANK AND RETURN THE FORWARD ROUTE IN REVERSE.
12.18	DEPART FROM DUKUDUKU NORTH (KHULA VILLAGE) PICK UP AND DROP OFF AT KWANTOMBELA, KWAMSIMANGO, KWAHLUMIZINGWE, KWADUBE, KWAXABA, EDIBHENI, KWANKOSI, KWAMBOKAZI, KWASANGWENI, KWANGCULAZA, KWANTULI, KWAMKHWEBEZI. TURN LEFT INTO R618 THEN INTO KHAYELISHA, NTOKOZWENI, GAWUZA, B86,22, EZINYAMENI, EMAGWABABENI, E19, CHECKERS, MONZI CLINIC, FROM CLINIC TO DUKUDUKU, RE-SETTLEMENT AND BACK TO MONZI ROAD, TURN LEFT AT ESLANGENI AND RETURN THE FORWARD ROUTE IN REVERSE.
12.19	CHARTER SERVICE FROM DUKUDUKU TAXI RANK TO POINT WITHIN THE PROVINCE OF KZN ONLY. NO PICKING UP OR SETTING DOWN OF PASSENGERS EN ROUTE.
12.20	FROM MTUBATUBA AT NKODIBE TO N2 PASS HLUHLUWE PASS MKUZE PASS PONGOLA PASS PIET RETIEF TO ERMELO TO BETHEL TO TRECHARD JOIN N3 TO SPRINGS TO GERMISTON IN JOHANNESBURG AND RETURN.

		<b>transport</b> Department: Transport Province of KwaZulu-Natal		GAZETTE LGKZNG71-2018-JAN REGION: ALL		
1)	Application	Number: APP0095242	2)	Gazette Number: LGKZNG71-2018-JAN		
	Applicant: C ID NO. 56110 Association:		4)	Applicant Address: SHOP 90A, FREE STYLE ALIWAL STREET, WORKSHOP DURBAN, KWAZULU NATAL KWA-ZULU NATAL 4001		
		ence Holder: NOT APPLICABLE APPLICABLE	6)	Existing Licence Holder Address: NOT APPLICABLE		
7)	Type of appl	lication: NEW OPERATING LICENCE	8)	Operating Licence Number: NOTAVAILABLE		
9)	Vehicle Type	e: MINIBUS TAXI	10)	1 X 9-16 (SEATED) + 0 (STANDING)		
11)		EATER NORTH				
12.1	FROM DL	JRBAN TO EASTLONDON DIRECT RETURN				
12.2	FROM DL	JRBAN TO EAST LONDON DIRECT RETURN	l			
12.3	from inand	da ( DURBAN) TO JOHANNESBURG				
12.4	FROM IN	ANDA ( DURBAN ) TO JOHANNESBURG				
12.5	RETURN	ROUTES: DURBAN TO INANDA (EMTSHEBH	HENI T	TAXI RANK)		
	3.1. FROM SOLDIERS WAY TAXI RANK, RIGHT INTO FIELD STREET, INTO ALBERT STREET, INTO UMGENI ROAD (R102) INTO NORTH COAST ROAD, INTO KWAMASHU HIGHWAY (M25), INTO MR93 AND PROCEED TO EMTSHEBHENI TAXI RANK AND TO ANY OF THE STARTING POINTS MENTIONED IN THE FORWARD JOURNEY.					
	OR					
40.0	ALONG T ALONG T		NG TH	REET, INTO CANNONGATE ROAD INTO THE N3, IE N2, LEFT INTO KWAMASHU HIGHWAY (M25), VERSE TO THE STARTING POINT.		
12.6						
	ROAD, IN EMTSHEI	ITO MARKET ROAD, LEFT INTO ALICE STRE ITO NORTH COAST ROAD, INTO KWAMASH BHENI TAXI RANK AND TO ANY OF THE ST/ Y IN REVERSE.	U HIG			
	OR					
	RIGHT INTO MARKET ROAD, ALONG MARKET ROAD, RIGHT INTO LEOPOLD STREET, INTO CANONGATE ROAD, INTO THE N3 ALONG THE N3 (WEST BOUND), INTO THE N2 ALONG THE N2, LEFT INTO KWAMASHU HIGHWAY (M25), ALONG THE M25 AND PROCEED A IN (1.5) ABOVE IN REVERSE TO THE STARTING.					
12.7	THE MR9		-	N:VIA NORTH COAST ROAD:INTO MR93,ALONG 5,INTO NORTH COAST ROAD, INTO UMGENI		
12.8	1. MTSEE	BHENI TO DURBAN VIA EKUKHANYENI.				
	1.1 EKUKHANYENI TO DURBAN FROM EMTSHEBHENI TAXI RANK(DESPATCHING POINT)ONM25/MR93, ALONG MR93, AROUND THA CIRCLE, PROCEED AND TURNING RIGHT INTO M27, ALONG M27 AND PROCEED INTO EKUKHANYENI, RETURN ALONG M27, TURNING LEFT INTO MR93, ALONG MR93, INTO KWAMASHU HIGHWAY(M25), ALONG M25, RIGHT INTO N2, ALONG THE N2, TURNING LEFT AT THE OFF-RAMP TO M21(INANDA ROAD), LEFT INTO INANDA ROAD, INTO SEA COW LAKE ROAD, RIGHT INTO NORTH COAST ROAD, INTO UMGENI ROAD AND CONTINUE AS PER(1.4) OR (1.5)BELOW, PICKING UP AND DROPPING OFF EN ROUTE.					

		transport		GAZETTE
Se.	× R	Department: Transport		LGKZNG71-2018-JAN
- CALLER COLLEGE	AND SALES	Province of KwaZulu-Natal		REGION: ALL
12.9	NYONI TH	IWELENYE TO DURBAN		
	ALONG M RETURN HIGHWAY INANDA F	127, PASSING HLOLOHOLO A TO M27, ALONG M27, LEFT I ((M25), ALONG M25, RIGHT I ROAD, ALONG INANDA ROAI	MR25/MR93, AROUND THE CIRCLE, TUR AND PROCEED ALONG ALONG ROAD TO INTO MR93, ALONG MR93, INTO MR936, I INTO THE N2, LEFT INTO INANDA ROAD( D, INTO SEA COW LAKE ROAD, RIGHT IN AS PER (1.4) OR (1.5) BELOW.	NYONI THWELENYE, AND NTO KWAMASHU M21) OFF-RAMP, LEFT INTO
12.10	EMSTHEE	3HENI TO DURBAN VIA EMA	CHOBENI (INANDA) / GWALA'S HOUSE	
	CIRCLE, F (D138), AL	PROCEED STRAIGHT PASSI	THABHENI TAXI RANK ON M25/MR93, AL NG INANDA POLICE STATION, ALONG NI 3 WAY, TURNING LEFT INTO DALMENY R	EWLANDS EXPRESS WAY
	RETURN.			
	NEWLANI INTO MRS N2,LEFT I ROAD, RI OFF-RAM	DS EXPRESS WAY TO GWAI 03, ALONG MR93, INTO KWA NTO M25 OFF-RAMP, (LEFT GHT INTO NORTH COAST R	LEFT INTO NEWLANDS EXPRESS WAY, LA'S HOUSE AND RETURN ALONG NEWL MASHU HIGHWAY (M25), ALONG M25, RI INTO M21 (INANDA ROAD), ALONG M21, OAD, RIGHT INTO NORTH COAST ROAD MGENI ROAD) INTO UMGENI ROAD (R102 ).	ANDS EXPRESS WAY, IGHT INTO N2, ALONG INTO SEA COW LAKE OR PROCEED ALONG THE
12.11	NGONGC	WENI TO DURBAN		
	INTO NEV CONTINU ALONG TI TURN LEF CONTINU	VLANDA EXPRESS WAY (P1 E ALONG THE ROADP138, T HE ROAD TURNING RIGHT I FT NEAR THE OLD POST OF E PASSING VUSUKUKHANY O UNTIL THE T-JUNCTION W	HENI ON M25/MR93, ALONG MR93 PASSI 38), ALONG P138, TURING RIGHT AFTER "URNING RIGHT AFTER PASSING EMAST NTO OLD MACHOBENI ROAD, ALONG OL FICE BUILDING AND CONTINUE PASSING A PRIMARY SCHOOL. AT THE T-JUNCTIC (ITH M27 AND PROCEED TO EMTSHEBHE	E PASSING EMASTEBHENI, EBHISINI, CONTINUE LD MACHOBENI ROAD, G ZIMELENI STORE DN WITH M27 AND
12.12	NAMIBIA FROM TH CIRCLE, F TURNING NAMIBIA, NEWLANI KWAMASI CONTINU	PROCEED STRAIGHT PASSI INTO F16 TREE ROAD, ALO CONTINUE ALONG AN UN-N DS EXPRESS WAY, ALONG I HU HIGHWAY (M25), ALONG E ALONG THE OFF-RAMP T	IBIA (INANDA): SHEBHENI TAXI RANK ON M25/MR93, AL NG INANDA POLICE STATION, ALONG NI NG F16 TREE ROAD, TURNING LEFT INT VAMED ROAD, TURN RIGHT INTO F16 TR NEWLANDS EXPRESS WAY, INTO MR93, M25, TURN RIGHT INTO N2, ALONG N2, O THE INTERSECTION WITH M19 (UMGE JMGENI ROAD AND CONTINUE AS PER (	EWLANDS EXPRESS WAY, O AN UN-NAMED ROAD TO EE ROAD, RIGHT INTO ALONG MR93, INTO LEFT INTO M21 OFF-RAMP, NI ROAD), LEFT INTO M19,
12.13	M25/MR93 PASSING ALONG BI BHEKUZU JUST BEF DRIVE, TU	3, ALONG THE M25, PASSIN INANDA POLICE STATION-( HEKUZULU DRIVE, TURN LE JLU DRIVE OR TURNING LEF ORE ETHEMBENI BUTCHEF	INI/ NONHLANHLA'S PLACE FROM EMTS G THE TRAFFIC CIRCLE, INTO NEWLANE INTO EMASTEBHISINI OR TURN LEFT IN EFT INTO A ROAD LEADING TO NAMIBIA T INTO ITHENDE DRIVE PASSING THE F RY, ALONG THIS ROAD UNTIL THE T-JUN J DRIVE, RIGHT INTO P138 AND PROCEE	DS EXPRESS WAY (P138), TO BHEKUZULU DRIVE, AND RETURN TURNING TO FIRST LEFT, TURNING LEFT ICTION WITH BHEKUZULU
12.14	INTO KWA OFF-RAM UMHLANO	AMASHU HIGHWAY (M25), A P TO THE M41, RIGHT INTO GA ROCKS DRIVE, LEFT INT	KS :FROM EMTSHEBHENI TAXI RANK ON LONG THE M25, LEFT INTO THE N2, ALO THE M41, ALONG THE M41, LEFT INTO A O UMHLANGA ROCKS DRIVE, INTO LIGH AXI RANK ON TANAGER WAY.	NG THE N2, LEFT INTO AN AN OFF-RAMP TO

	trans
	Departmer
	Transport
ALSISTIKUME SALVE	Province of

transport Department:



**REGION: ALL** 

Province of KwaZulu-Natal 12.15 FROM ANY OF THE ABOVE ROUTES IN 1 TO DURBAN: VIA SPHAGHETTI JUNCTION. INTO MR93, ALONG MR93, INTO KWAMASHU HIGHWAY (M25), ALONG M25 TURN RIGHT INTO THE N2, ALONG THE N2, LEFT INTO THE N3 ON RAMP, ALONG THE N3, INTO OLD DUTCH ROAD ? (LEFT INTO CENTENARY ROAD AND PROCEED TO CENTENARY ROAD TAXI RANK) OR (INTO ALICE STREET, RIGHT INTO SOLDIERS WAY AND PROCEED TO SOLDIERS WAY TAXI RANK AND RETURN AS FOLLOWS: **RETURN ROUTES:** 4.1. FROM CENTENARY ROAD TAXI RANK RETURN TO WESTERN FREEWAY, M3 AND RETURN TO STARTING POINT ALONG THE SAME ROUTE IN REVERSE. 4.2. FROM SOLDIERS WAY TAXI RANK INTO PINE STREET AND PROCEED TO THE WESTERN FREEWAY (N3) AND RETURN TO THE STARTING POINT AS IN 4.1 5. FROM ANY OF THE ABOVE STARTING POINTS TO DURBAN : VIA NORTH COAST ROAD: INTO MR93, ALONG THE MR93, INTO KWAMASHU HIGHWAY (M25), ALONG M25, INTO NORTH COAST ROAD, INTO UMGENI ROAD AND CONTINUE AS PER(1.4) OR (1.5) ABOVE. 12.16 FROM EMTSHEBHENI TAXI RANK ON M25/MR93, ALONG MR93, INTO KWAMASHU HIGHWAY (M25), ALONG THE M25, LEFT INTO THE N2, ALONG THE N2, LEFT INTO AN OFF-RAMP TO THE M41, RIGHT INTO THE M41, ALONG THE M41, LEFT INTO AN OFF-RAMP TO UMHLANGA ROCKS DRIVE, LEFT INTO UMHLANGA ROCKS DRIVE, INTO LIGHTHOUSE ROAD, LEFT INTO TANAGER WAY TO THE APPROVED TAXI RANK IN TANAGER WAY. RETURN ROUTE: UMHLANGA ROCKS TO EMTSHEBHENI FROM AN APPROVED TAXI RANK IN TANAGER WAY, ALONG TANAGER WAY, RIGHT INTO LAGOON DRIVE, RIGHT INTO LIGHTHOUSE ROAD, INTO UMHLANGA ROCKS DRIVE, ALTERNATE 1 RIGHT INTO THE ON-RAMP TO THE M41. ALONG THE M41. LEFT INTO THE N2. ALONG THE N2. LEFT INTO THE OFF-RAMP TO KWAMASHU HIGHWAY (M25), RIGHT INTO KWAMASHU HIGHWAY, ALONG M25, INTO MR93, AND PROCEED TO EMTSHEBHENI TAXI RANK ON M25/MR93. AI TERNATE 2 UMHLANGA ROCKS DRIVE, RIGHT INTO BLACKBURN ROAD, RIGHT INTO NORTH COAST ROAD, INTO KWAMASHU HIGHWAY (M25), ALONG THE M25, INTO MR93 AND PROCEED TO EMTSHEBHENI TAXI RANK ON M25/MR93. RESTRICTION NO SETTING DOWN OF PASSENGERS ON UMHLANGA ROCKS DRIVE AND BLACKBURN ROAD ON RETURN LEG, PASSENGERS TO BE DROPPED OFF ONLY ON FORWARD LEG. 12.17 PUTCO DEPORT TO DURBAN VIA MSHAYAZAFE: FROM EMTSHEBHENI TAXI RANK ON M25/MR93. ALONG M25, TURN RIGHT INTO KWAMSHAYAZAFE (OLD CASSIM STORE), PROCEED ALONG THAT ROAD, TURNING RIGHT BEFORE DEPART, PROCEED ALONG THE NARROW ROAD AND RETURN TURNING RIGHT INTO M25 AND PROCEED AS IN (1.4) OR (1.5) ABOVE. PUTCO DEPORT/SPORTS GROUND/SAWOTIFROM: EMTSHEBHENI TAXI RANK ON M25/MR93, ALONG 12.18 M25, PASSING SHEMBE MEMEORIAL/KWAMAWULA, TURN LEFT INTO A ROAD OPPOSITE THE ROAD LEADING TO THE OLD PUTCO DEPORT, ALONG THIS ROAD TURNING LEFT JUST AFTER THE SPORTS GROUND, CONTINEU PASSING KWASAWOTI, AT THE T-JUNCTION TURN RIGHT PROCEEDING UNTIL THE T-JUNCTION WHICH BECOMES WESTHAM DRIVE, TURN RIGHT PASSING THE SPORTS GROUND, TURN LEFT INTO M25. 12.19 1.4 MTSHEBHENI TO DURBAN VIA NGOQOKAZI. NGOQOKAZI TO DURBAN. FROM THE STARTING POINT AT EMTSHEBHENI TAXI RANK ON MR25/MR93, ALONG MR93 AROUND THE CIRCLE, TURNING RIGHT INTO M27, ALONG M27, LEFT INTO MR93/M25, ALONG M25, INTO KWA-MASHU HIGHWAY (M25), TURN RIGHT INTO N2, ALONG THE N2, TURN LEFT INTO THE M21 (INANDA ROAD) OFF-RAMP, LEFT INTO M21, INTO SEA COW LAKE ROAD, RIGHT INTO NORTH COAST ROAD, INTO SOLDIER'S WAY AND PROCEED TO SOLDIER'S WAY TAXI RANK, OR RIGHT INTO LEOPOLD STREET, RIGHT INTO

WARWICK AVENUE, INTO CENTENARY ROAD AND PROCEED TO CENTENARY ROAD TAXI RANK.

		<b>transport</b> Department: Transport Province of KwaZulu-Nata	al	<b>GAZETTE</b> LGKZNG71-2018-JAN REGION: ALL
12.20	CONGO T FROM TH CIRCLE, 1 PROCEEL TURN LEF (R12), INT (RIGHT IN PROCEEL ALTERNA UMGENI F INTO BAY SOLDIER' SOLDIER' SOLDIER' LEFT INTO TO CENTI LEFT INTO TO CENTI	TURNING RIGHT INTO M27 TO CONGO AND RETURN T INTO MR93, ALONG MR O UMGENI ROAD,-(INTO S ITO LEOPOLD STREET, RIG D TO CENTENARY ROAD T TIVELY ROAD,-(LEFT INTO ARGYLI Y TERRACE, RIGHT INTO S S WAY, RIGHT INTO QUEE S WAY TAXI RANK).SOLDI D LEOPOLD STREET, RIGH ENARY ROAD TAXI RANK. D LEOPOLD SREET, RIGH ENARY ROAD TAXI RANK.	ISTHEBHENI TAXI RANK ON M25/MR93, A , ALONG M27, TURNING RIGHT INTO UN- N ALONG THE SAME ROUTE TURNING LE 93, INTO KWAMASHU HIGHWAY (M25), IN OLDIER'S WAY AND PROCEED TO SOLD GHT INTO WARWICK AVENUE, INTO CEN	NAMED ROAD AND EFT INTO M27, ALONG M27, NTO NORTH COAST ROAD DIER'S WAY TAXI RANK), OR ITENARY ROAD, AND INTO POINT ROAD, RIGHT E ROAD, LEFT INTO AND PROCEED TO INTO RUSSEL STREET, ENARY ROAD AND PROCEED EET, INTO RUSSEL STREET, NARY ROAD AND PROCEED NTO WARWICK AVENUE,
12.21		ANDA TO POINTS WITHIN F NG UP OR SETTING DOWN	PROVINCE OF KZN ONLY, N OF PASSENGERS EN ROUTE	
12.22	TURNING	RIGHT INTO M27, AND PR 93, ALONG MR93, INTO KW O INANDA ROAD (M21) OFI	N MR25/MR93, ALONG MR93, AROUND T OCEED TO AMATIKWE(SS), AND RETUR AMASHU HIGHWAY(M25), ALONG M25, F F-RAMP, LEFT INT INTO INANDA ROAD, A NORTH COAST ROAD, INTO UMGENI RC	N ALONG M27, TURN LEFT RIGHT INTO N2, ALONG N2, ALONG INANDA ROAD, INTO
12.23	FROM KW	AMASHU TO JOHANNESB	URG DIRECT RETURN	

			<b>transport</b> Department: Transport <b>Province of KwaZul</b>	u-Natal			ETTE 571-2018-JAN : ALL
1)	Арр	lication N	umber: APP0095284	ļ	2)	Gazette Number: LGKZNG71-2	2018-JAN
3)	ID N	<b>IO</b> . 194602		ITH AFRICA (PTY) LTD	4)	Applicant Address: P O BOX 1606 DURBAN KWA-ZULU NATAL 4000	
5)			n <b>ce Holder:</b> NOT API PPLICABLE	PLICABLE	6)	Existing Licence Holder Addr NOT APPLICABLE	ess:
7)	Тур	e of appli	cation: NEW OPERA	TING LICENCE	8)	Operating Licence Number: N	OTAVAILABLE
9)	Veh	icle Type:	OTHER		10)	1 X 13 (SEATED) + 0 (STANDII	NG)
11)	Reg	jion: DUR	BAN CENTRAL				
12.1						) KING SHAKA INTERNATIONA /INCE OF KWA-ZULU NATAL.	L AIRPORT TO
12.2						OM KING SHAKA INTERNATION INCE OF KWA-ZULU NATAL.	AL AIRPORT TO

			<b>transport</b> Department: Transport Province of KwaZulu-Natal		<b>GAZETTE</b> LGKZNG71-2018-JAN REGION: ALL		
1)	Ар	plication I	Number: APP0095285	2)	Gazette Number: LGKZNG71-2018-JAN		
3)	ID	NO. 54122	AVIS GUMEDE 30339089 INANDA TAXI OWNERS ASSOCIATION	4)	Applicant Address: P O BOX C274 INANDA NEWTOWN KWA-ZULU NATAL 4000		
	5) Existing Licence Holder: NOT APPLICABLE ID NO. NOT APPLICABLE			6)	Existing Licence Holder Address: NOT APPLICABLE		
7)	Ту	pe of appl	ication: NEW OPERATING LICENCE	8)	Operating Licence Number: NOTAVAILABLE		
9)	Ve	hicle Type	: MINIBUS	10)	1 X 15 (SEATED) + 0 (STANDING)		
11)	Re	gion: GRE	ATER NORTH				
12.1		FROM DU	IRBAN TO EASTLONDON DIRECT RETURN				
12.2		FROM DL	IRBAN TO EAST LONDON DIRECT RETURN				
12.3		from inand	a ( DURBAN) TO JOHANNESBURG				
12.4		FROM IN	ANDA ( DURBAN ) TO JOHANNESBURG				
12.5		RETURN	ROUTES: DURBAN TO INANDA (EMTSHEBH	IENI T	AXI RANK)		
	3.1. FROM SOLDIERS WAY TAXI RANK, RIGHT INTO FIELD STREET, INTO ALBERT STREET, INTO UMGENI ROAD (R102) INTO NORTH COAST ROAD, INTO KWAMASHU HIGHWAY (M25), INTO MR93 AND PROCEED TO EMTSHEBHENI TAXI RANK AND TO ANY OF THE STARTING POINTS MENTIONED IN THE FORWARD JOURNEY.						
		OR					
		ALONG T		NG TH	REET, INTO CANNONGATE ROAD INTO THE N3, E N2, LEFT INTO KWAMASHU HIGHWAY (M25), VERSE TO THE STARTING POINT.		
12.6		FROM CE	NTENARY ROAD TAXI RANK.				
		ROAD, IN EMTSHEE	TO MARKET ROAD, LEFT INTO ALICE STRE TO NORTH COAST ROAD, INTO KWAMASH BHENI TAXI RANK AND TO ANY OF THE STA ( IN REVERSE.	U HIG	EFT INTO ALBERT STREET INTO UMGENI HWAY (M25) INTO M93, PROCEED TO G POINTS MENTIONED ON THE FORWARD		
		OR					
		RIGHT INTO MARKET ROAD, ALONG MARKET ROAD, RIGHT INTO LEOPOLD STREET, INTO CANONGATE ROAD, INTO THE N3 ALONG THE N3 (WEST BOUND), INTO THE N2 ALONG THE N2, LEFT INTO KWAMASHU HIGHWAY (M25), ALONG THE M25 AND PROCEED A IN (1.5) ABOVE IN REVERSE TO THE STARTING.					
12.7		FROM ANY OF THE ABOVE STARTING POINTS TO DURBAN:VIA NORTH COAST ROAD:INTO MR93,ALON THE MR93, INTO KWAMASUH HIGHWAY (M25) ALONG M25,INTO NORTH COAST ROAD, INTO UMGENI ROAD AND CONTINUE AS PER (1.4)OR(1.5).					
12.8		1. MTSEB	HENI TO DURBAN VIA EKUKHANYENI.				
		1.1 EKUKHANYENI TO DURBAN VIA EKUKHANTENI. 1.1 EKUKHANYENI TO DURBAN FROM EMTSHEBHENI TAXI RANK(DESPATCHING POINT)ONM25/MR93, ALONG MR93, AROUND THA CIRCLE, PROCEED AND TURNING RIGHT INTO M27, ALONG M27 AND PROCEED INTO EKUKHANYENI, RETURN ALONG M27, TURNING LEFT INTO MR93, ALONG MR93, INTO KWAMASHU HIGHWAY(M25), ALONG M25, RIGHT INTO N2, ALONG THE N2, TURNING LEFT AT THE OFF-RAMP TO M21(INANDA ROAD), LEFT INTO INANDA ROAD, INTO SEA COW LAKE ROAD, RIGHT INTO NORTH COAST ROAD, INTO UMGENI ROAD AND CONTINUE AS PER(1.4) OR (1.5)BELOW, PICKING UP AND DROPPING OFF EN ROUTE.					

		<b>transport</b> Department: Transport		GAZETTE LGKZNG71-2018-JAN
- ALASSING	AND STREET	Province of KwaZulu-Nata	1	REGION: ALL
12.9	NYONI TH	IWELENYE TO DURBAN		
	ALONG M RETURN HIGHWAY	127, PASSING HLOLOHOLO TO M27, ALONG M27, LEFT ((M25), ALONG M25, RIGHT ROAD, ALONG INANDA ROA	N MR25/MR93, AROUND THE CIRCLE, TUI AND PROCEED ALONG ALONG ROAD TO INTO MR93, ALONG MR93, INTO MR936, INTO THE N2, LEFT INTO INANDA ROAD AD, INTO SEA COW LAKE ROAD, RIGHT IN E AS PER (1.4) OR (1.5) BELOW.	O NYONI THWELENYE, AND INTO KWAMASHU (M21) OFF-RAMP, LEFT INTO
12.10	EMSTHEE	BHENI TO DURBAN VIA EM	ACHOBENI (INANDA) / GWALA'S HOUSE	
	CIRCLE, I (D138), AI	PROCEED STRAIGHT PASS	STHABHENI TAXI RANK ON M25/MR93, AI SING INANDA POLICE STATION, ALONG N S WAY, TURNING LEFT INTO DALMENY F	EWLANDS EXPRESS WAY
	RETURN.			
	NEWLANI INTO MRS N2,LEFT I ROAD, RI OFF-RAM	DS EXPRESS WAY TO GWA 33, ALONG MR93, INTO KWA NTO M25 OFF-RAMP, (LEF GHT INTO NORTH COAST I	E LEFT INTO NEWLANDS EXPRESS WAY, ALA'S HOUSE AND RETURN ALONG NEWI AMASHU HIGHWAY (M25), ALONG M25, R T INTO M21 (INANDA ROAD), ALONG M21 ROAD, RIGHT INTO NORTH COAST ROAD IMGENI ROAD) INTO UMGENI ROAD (R10 5).	LANDS EXPRESS WAY, RIGHT INTO N2, ALONG , INTO SEA COW LAKE O OR PROCEED ALONG THE
12.11	NGONGC	WENI TO DURBAN		
	INTO NEV CONTINU ALONG T TURN LEI CONTINU	VLANDA EXPRESS WAY (P IE ALONG THE ROADP138, HE ROAD TURNING RIGHT FT NEAR THE OLD POST O IE PASSING VUSUKUKHAN O UNTIL THE T-JUNCTION \	SHENI ON M25/MR93, ALONG MR93 PASS 138), ALONG P138, TURING RIGHT AFTER TURNING RIGHT AFTER PASSING EMAS INTO OLD MACHOBENI ROAD, ALONG O FFICE BUILDING AND CONTINUE PASSIN YA PRIMARY SCHOOL. AT THE T-JUNCTION WITH M27 AND PROCEED TO EMTSHEBH	R PASSING EMASTEBHENI, TEBHISINI, CONTINUE LD MACHOBENI ROAD, IG ZIMELENI STORE ON WITH M27 AND
12.12		3HENI TO DURBAN VIA NAM TO DURBAN	/IBIA (INANDA):	
	FROM TH CIRCLE, I TURNING NAMIBIA, NEWLANI KWAMAS CONTINU	E STARTING POINT AT EM PROCEED STRAIGHT PASS INTO F16 TREE ROAD, AL CONTINUE ALONG AN UN- DS EXPRESS WAY, ALONG HU HIGHWAY (M25), ALONG E ALONG THE OFF-RAMP	TSHEBHENI TAXI RANK ON M25/MR93, AI SING INANDA POLICE STATION, ALONG N ONG F16 TREE ROAD, TURNING LEFT IN NAMED ROAD, TURN RIGHT INTO F16 TF NEWLANDS EXPRESS WAY, INTO MR93, G M25, TURN RIGHT INTO N2, ALONG N2, TO THE INTERSECTION WITH M19 (UMGE UMGENI ROAD AND CONTINUE AS PER	EWLANDS EXPRESS WAY, TO AN UN-NAMED ROAD TO REE ROAD, RIGHT INTO , ALONG MR93, INTO , LEFT INTO M21 OFF-RAMP, ENI ROAD), LEFT INTO M19,
12.13	M25/MR93 PASSING ALONG B BHEKUZU JUST BEF DRIVE, TU	3, ALONG THE M25, PASSIN INANDA POLICE STATION- HEKUZULU DRIVE, TURN L JLU DRIVE OR TURNING LE FORE ETHEMBENI BUTCHE	HINI/ NONHLANHLA'S PLACE FROM EMTS NG THE TRAFFIC CIRCLE, INTO NEWLANI (INTO EMASTEBHISINI OR TURN LEFT IN EFT INTO A ROAD LEADING TO NAMIBIA EFT INTO ITHENDE DRIVE PASSING THE I RY, ALONG THIS ROAD UNTIL THE T-JUN U DRIVE, RIGHT INTO P138 AND PROCES	DS EXPRESS WAY (P138), ITO BHEKUZULU DRIVE, AND RETURN TURNING TO FIRST LEFT, TURNING LEFT NCTION WITH BHEKUZULU
12.14	INTO KW/ OFF-RAM UMHLAN	AMASHU HIGHWAY (M25), / IP TO THE M41, RIGHT INT( GA ROCKS DRIVE, LEFT IN	CKS :FROM EMTSHEBHENI TAXI RANK ON ALONG THE M25, LEFT INTO THE N2, ALC D THE M41, ALONG THE M41, LEFT INTO A TO UMHLANGA ROCKS DRIVE, INTO LIGH TAXI RANK ON TANAGER WAY.	ONG THE N2, LEFT INTO AN AN OFF-RAMP TO

		<b>transport</b> Department: Transport Province of KwaZulu-Nata	I	<b>GAZETTE</b> LGKZNG71-2018-JAN REGION: ALL
12.15	INTO MRS ALONG T CENTENA INTO SOL RETURN 4.1. FROM STARTING 4.2. FROM (N3) AND 5. FROM	93, ALONG MR93, INTO KWA HE N2, LEFT INTO THE N3 ( ARY ROAD AND PROCEED DIERS WAY AND PROCEEI ROUTES: A CENTENARY ROAD TAXI G POINT ALONG THE SAME A SOLDIERS WAY TAXI RAN RETURN TO THE STARTING ANY OF THE ABOVE START	IK INTO PINE STREET AND PROCEED	TURN RIGHT INTO THE N2, OUTCH ROAD ? (LEFT INTO R (INTO ALICE STREET, RIGHT RETURN AS FOLLOWS: AY, M3 AND RETURN TO TO THE WESTERN FREEWAY I COAST ROAD:
12.16	FROM EM ALONG T INTO THE UMHLANG	TSHEBHENI TAXI RANK ON HE M25, LEFT INTO THE N2 M41, ALONG THE M41, LEI GA ROCKS DRIVE, INTO LIG IK IN TANAGER WAY.	NTINUE AS PER(1.4) OR (1.5) ABOVE. N M25/MR93, ALONG MR93, INTO KWAN A ALONG THE N2, LEFT INTO AN OFF-F FT INTO AN OFF-RAMP TO UMHLANGA CHTHOUSE ROAD, LEFT INTO TANAGE	RAMP TO THE M41, RIGHT ROCKS DRIVE, LEFT INTO
	UMHLANG FROM AN DRIVE, RI ALTERNA RIGHT IN INTO THE INTO MRS	GA ROCKS TO EMTSHEBHE I APPROVED TAXI RANK IN IGHT INTO LIGHTHOUSE RO TE 1 TO THE ON-RAMP TO THE I E OFF-RAMP TO KWAMASHI 93, AND PROCEED TO EMTS	ENI TANAGER WAY, ALONG TANAGER WA DAD, INTO UMHLANGA ROCKS DRIVE, M41, ALONG THE M41, LEFT INTO THE U HIGHWAY (M25), RIGHT INTO KWAM, SHEBHENI TAXI RANK ON M25/MR93.	N2, ALONG THE N2, LEFT
	KWAMAS RANK ON RESTRIC NO SETT	GA ROCKS DRIVE, RIGHT IN HU HIGHWAY (M25), ALONG I M25/MR93. TION ING DOWN OF PASSENGEF	NTO BLACKBURN ROAD, RIGHT INTO N G THE M25, INTO MR93 AND PROCEED RS ON UMHLANGA ROCKS DRIVE AND DROPPED OFF ONLY ON FORWARD L	D TO EMTSHEBHENI TAXI BLACKBURN ROAD ON
12.17	ALONG M ROAD, TU	125, TURN RIGHT INTO KWA JRNING RIGHT BEFORE DE	SHAYAZAFE: FROM EMTSHEBHENI TA MSHAYAZAFE (OLD CASSIM STORE), PART, PROCEED ALONG THE NARRON OCEED AS IN (1.4) OR (1.5) ABOVE.	PROCEED ALONG THAT
12.18	M25, PAS LEADING GROUND THE T-JU	SING SHEMBE MEMEORIAL TO THE OLD PUTCO DEPC , CONTINEU PASSING KWA	SAWOTIFROM: EMTSHEBHENI TAXI RA /KWAMAWULA, TURN LEFT INTO A RO RT, ALONG THIS ROAD TURNING LEF SAWOTI, AT THE T-JUNCTION TURN R WESTHAM DRIVE, TURN RIGHT PASSI	DAD OPPOSITE THE ROAD T JUST AFTER THE SPORTS RIGHT PROCEEDING UNTIL
12.19	NGOQOK FROM TH CIRCLE, HIGHWAY RAMP, LE WAY AND	TURNING RIGHT INTO M27, ((M25), TURN RIGHT INTO N EFT INTO M21, INTO SEA CO PROCEED TO SOLDIER'S	GOQOKAZI. TSHEBHENI TAXI RANK ON MR25/MR93 ALONG M27, LEFT INTO MR93/M25, AL N2, ALONG THE N2, TURN LEFT INTO T DW LAKE ROAD, RIGHT INTO NORTH C WAY TAXI RANK, OR RIGHT INTO LEOI RY ROAD AND PROCEED TO CENTEN/	ONG M25, INTO KWA-MASHU HE M21 (INANDA ROAD)OFF- COAST ROAD, INTO SOLDIER'S POLD STREET, RIGHT INTO

		<b>transport</b> Department: Transport Province of KwaZulu-Nata	1	<b>GAZETTE</b> LGKZNG71-2018-JAN REGION: ALL
12.20	CONGO T FROM TH CIRCLE, 1 PROCEEL TURN LEF (R12), INT (RIGHT IN PROCEEL ALTERNA UMGENI F INTO BAY SOLDIER' SOLDIER' SOLDIER' LEFT INTO TO CENTI LEFT INTO TO CENTI	TURNING RIGHT INTO M27 TO CONGO AND RETURN T INTO MR93, ALONG MR O UMGENI ROAD,-(INTO S ITO LEOPOLD STREET, RIG D TO CENTENARY ROAD T TIVELY ROAD,-(LEFT INTO ARGYLI TERRACE, RIGHT INTO S S WAY, RIGHT INTO QUEE S WAY TAXI RANK).SOLDI D LEOPOLD STREET, RIGH ENARY ROAD TAXI RANK. D LEOPOLD SREET, RIGH ENARY ROAD TAXI RANK.	STHEBHENI TAXI RANK ON M25/MR93, A , ALONG M27, TURNING RIGHT INTO UN- NALONG THE SAME ROUTE TURNING LE 93, INTO KWAMASHU HIGHWAY (M25), IN OLDIER'S WAY AND PROCEED TO SOLD GHT INTO WARWICK AVENUE, INTO CEN	NAMED ROAD AND EFT INTO M27, ALONG M27, ITO NORTH COAST ROAD IER'S WAY TAXI RANK), OR ITENARY ROAD, AND NTO POINT ROAD, RIGHT E ROAD, LEFT INTO AND PROCEED TO INTO RUSSEL STREET, ENARY ROAD AND PROCEED EET, INTO RUSSEL STREET, NARY ROAD AND PROCEED NTO WARWICK AVENUE,
12.21		ANDA TO POINTS WITHIN F NG UP OR SETTING DOWN	PROVINCE OF KZN ONLY, I OF PASSENGERS EN ROUTE	
12.22	TURNING	RIGHT INTO M27, AND PR 93, ALONG MR93, INTO KW O INANDA ROAD (M21) OFI	N MR25/MR93, ALONG MR93, AROUND T OCEED TO AMATIKWE(SS), AND RETUR AMASHU HIGHWAY(M25), ALONG M25, R F-RAMP, LEFT INT INTO INANDA ROAD, A NORTH COAST ROAD, INTO UMGENI RC	N ALONG M27, TURN LEFT RIGHT INTO N2, ALONG N2, ALONG INANDA ROAD, INTO
12.23	FROM KW	AMASHU TO JOHANNESB	URG DIRECT RETURN	

		<b>transport</b> Department: Transport Province of KwaZulu-Natal		<b>GAZETTE</b> LGKZNG71-2018-JAN REGION: ALL		
1)	Application I	Number: APP0095282	2)	Gazette Number: LGKZNG71-2018-JAN		
3)	ID NO. 19462	BARLOWORLD SOUTH AFRICA(PTY)LTD 166107 NOT AVAILABLE	4)	Applicant Address: P O BOX 1606 DURBAN 4000		
5)	Existing Lice ID NO. NOT A	ence Holder: NOT APPLICABLE APPLICABLE	6)	Existing Licence Holder Address: NOT APPLICABLE		
7)	Type of appl	ication: NEW OPERATING LICENCE	8)	Operating Licence Number: NOTAVAILABLE		
9)	Vehicle Type	: OTHER	10)	1 X 13 (SEATED) + 0 (STANDING)		
11)	1) Region: DURBAN CENTRAL					
12.1		CHARTER SERVICE AND THEIR PERSONAL EFFECTS FROM KING SHAKA INTERNATIONAL AIRPORT TO PRE-ARRANGED COLLECTION POINTS WITHIN THE PROVINCE OF KWA-ZULU NATAL.				

		<b>transport</b> Department:         Transport         Province of KwaZulu-Natal		GAZETTE LGKZNG71-2018-JAN REGION: ALL
1)	Ар	pplication Number: APP0095283	2)	Gazette Number: LGKZNG71-2018-JAN
3)	ĪD	pplicant:  BARLOWORLD SOUTH AFRICA (PTY) LTE NO. 194602166107 ssociation: NOT AVAILABLE	) 4)	Applicant Address: P O BOX 1606 DURBAN KWA-ZULU NATAL 4000
5)		kisting Licence Holder: NOT APPLICABLE NO. NOT APPLICABLE	6)	Existing Licence Holder Address: NOT APPLICABLE
7)	Ту	pe of application: NEW OPERATING LICENCE	8)	<b>Operating Licence Number:</b> NOTAVAILABLE
9)	Ve	ehicle Type: OTHER	10)	1 X 13 (SEATED) + 0 (STANDING)
11)	Re	egion: DURBAN CENTRAL		
12.1	1	CHARTER SERVICE AND THEIR PERSONAL EFFEC PRE-ARRANGED COLLECTION POINTS WITHIN THE		
12.2	2	CHARTER SERVICE AND THEIR PERSONAL EFFEC PRE-ARRANGED COLLECTION POINTS WITHIN THE		

			<b>transpor</b> Department: Transport <b>Province of Kwa</b>			<b>GAZETTE</b> LGKZNG71-2018-JAN REGION: ALL
1)	Applica	tion	Number: APP0095	307	2)	Gazette Number: LGKZNG71-2018-JAN
3)	Applicant: TM KHOZA ID NO. 8308275274081 Association: INANDA TAXI OWNERS ASSOCIATION		4)	Applicant Address: C 379 NEWTOWN INANDA KWAZULU NATAL 4310		
5)			ence Holder: NOT APPLICABLE	APPLICABLE	6)	Existing Licence Holder Address: NOT APPLICABLE
7)	Type of	appl	ication: NEW OPE	RATING LICENCE	8)	Operating Licence Number: NOTAVAILABLE
9)	Vehicle	Туре	: MINIBUS TAXI		10)	1 X 9-16 (SEATED) + 0 (STANDING)
11)	Region	GRE	EATER NORTH			
12.1	FRO	M DL	JRBAN TO EASTL	ONDON DIRECT RETU	JRN	
12.2	FRO	M DL	JRBAN TO EAST L	ONDON DIRECT RET	URN	
12.3	from	inan	da ( DURBAN) TO	JOHANNESBURG		
12.4	FRO	M IN	ANDA ( DURBAN )	TO JOHANNESBURG		
12.5	RET	JRN	ROUTES: DURBA	N TO INANDA (EMTSH	IEBHENI T	FAXI RANK)
	<ul> <li>3.1. FROM SOLDIERS WAY TAXI RANK, RIGHT INTO FIELD STREET, INTO ALBERT STREET, INTO UMGENI ROAD (R102) INTO NORTH COAST ROAD, INTO KWAMASHU HIGHWAY (M25), INTO MR93 AN PROCEED TO EMTSHEBHENI TAXI RANK AND TO ANY OF THE STARTING POINTS MENTIONED IN TH FORWARD JOURNEY.</li> <li>OR</li> <li>3.2. RIGHT INTO FIELD STREET, LEFT INTO LEOPOLD STREET, INTO CANNONGATE ROAD INTO THE ALONG THE N3 (WEST BOUND ), INTO THE N2, ALONG THE N2, LEFT INTO KWAMASHU HIGHWAY (M25)</li> </ul>				KWAMASHU HIGHWAY (M25), INTO MR93 AND F THE STARTING POINTS MENTIONED IN THE REET, INTO CANNONGATE ROAD INTO THE N3,	
12.6	FRO	M CE	ENTENARY ROAD	TAXI RANK.		
	ROA EMT	D, IN SHEI	TO NORTH COAS	T ROAD, INTO KWAM	ASHU HIG	EFT INTO ALBERT STREET INTO UMGENI HWAY (M25) INTO M93, PROCEED TO IG POINTS MENTIONED ON THE FORWARD
	OR					
	ROA	D, IN MAS	TO THE N3 ALON HU HIGHWAY (M2	G THE N3 (WEST BOL	JND), İNTC	HT INTO LEOPOLD STREET, INTO CANONGATE O THE N2 ALONG THE N2, LEFT INTO CEED A IN (1.5) ABOVE IN REVERSE TO THE
12.7	THE	MR9		UH HIGHWAY (M25) A		N:VIA NORTH COAST ROAD:INTO MR93,ALONG 5,INTO NORTH COAST ROAD, INTO UMGENI
12.8	1. M	SEE	BHENI TO DURBAN	N VIA EKUKHANYENI.		
	FRO CIRO RET ALO LEF	M EN JRN JRN MG M MINT ENI	PROCEED AND TI ALONG M27, TUR 125, RIGHT INTO 1 O INANDA ROAD,	I RANK(DESPATCHING JRNING RIGHT INTO M NING LEFT INTO MR9 I2, ALONG THE N2, TU INTO SEA COW LAKE	VI27, ALÓN 13, ALONG JRNING LE E ROAD, RI	DNM25/MR93, ALONG MR93, AROUND THA NG M27 AND PROCEED INTO EKUKHANYENI, MR93, INTO KWAMASHU HIGHWAY(M25), EFT AT THE OFF-RAMP TO M21(INANDA ROAD), IGHT INTO NORTH COAST ROAD, INTO DW, PICKING UP AND DROPPING OFF EN

		transport		GAZETTE
		Department:		LGKZNG71-2018-JAN
		Transport Province of KwaZulu-Natal		REGION: ALL
12.9		WELENYE TO DURBAN		
12.9				
	ALONG M RETURN HIGHWAY	27, PASSING HLOLOHOLO A TO M27, ALONG M27, LEFT II ((M25), ALONG M25, RIGHT II ROAD, ALONG INANDA ROAD	MR25/MR93, AROUND THE CIRCLE, TUR ND PROCEED ALONG ALONG ROAD TO NTO MR93, ALONG MR93, INTO MR936, II NTO THE N2, LEFT INTO INANDA ROAD(N , INTO SEA COW LAKE ROAD, RIGHT INT AS PER (1.4) OR (1.5) BELOW.	NYONI THWELENYE, AND NTO KWAMASHU M21) OFF-RAMP, LEFT INTO
12.10	EMSTHEE	BHENI TO DURBAN VIA EMAC	CHOBENI (INANDA) / GWALA'S HOUSE	
	CIRCLE, F (D138), Al	PROCEED STRAIGHT PASSIN	THABHENI TAXI RANK ON M25/MR93, AL IG INANDA POLICE STATION, ALONG NE WAY, TURNING LEFT INTO DALMENY RO	WLANDS EXPRESS WAY
	RETURN.			
	NEWLANI INTO MR9 N2,LEFT I ROAD, RI OFF-RAM	DS EXPRESS WAY TO GWAL 03, ALONG MR93, INTO KWAN NTO M25 OFF-RAMP, (LEFT GHT INTO NORTH COAST RO	LEFT INTO NEWLANDS EXPRESS WAY, F A'S HOUSE AND RETURN ALONG NEWL/ MASHU HIGHWAY (M25), ALONG M25, RIG INTO M21 (INANDA ROAD), ALONG M21, DAD, RIGHT INTO NORTH COAST ROAD IGENI ROAD) INTO UMGENI ROAD (R102	ANDS EXPRESS WAY, GHT INTO N2, ALONG INTO SEA COW LAKE OR PROCEED ALONG THE
12.11	NGONGC	WENI TO DURBAN		
	INTO NEV CONTINU ALONG T TURN LEI CONTINU	VLANDA EXPRESS WAY (P13 E ALONG THE ROADP138, TI HE ROAD TURNING RIGHT IN FT NEAR THE OLD POST OFF E PASSING VUSUKUKHANY/ O UNTIL THE T-JUNCTION WI	ENI ON M25/MR93, ALONG MR93 PASSIN 8), ALONG P138, TURING RIGHT AFTER JRNING RIGHT AFTER PASSING EMAST ITO OLD MACHOBENI ROAD, ALONG OL FICE BUILDING AND CONTINUE PASSING A PRIMARY SCHOOL. AT THE T-JUNCTIO TH M27 AND PROCEED TO EMTSHEBHE	PASSING EMASTEBHENI, EBHISINI, CONTINUE D MACHOBENI ROAD, S ZIMELENI STORE N WITH M27 AND
12.12		BHENI TO DURBAN VIA NAMI TO DURBAN	BIA (INANDA):	
	FROM TH CIRCLE, F TURNING NAMIBIA, NEWLANI KWAMAS CONTINU	E STARTING POINT AT EMTS PROCEED STRAIGHT PASSIN INTO F16 TREE ROAD, ALOI CONTINUE ALONG AN UN-N DS EXPRESS WAY, ALONG N HU HIGHWAY (M25), ALONG E ALONG THE OFF-RAMP TO	SHEBHENI TAXI RANK ON M25/MR93, AL IG INANDA POLICE STATION, ALONG NE NG F16 TREE ROAD, TURNING LEFT INTO AMED ROAD, TURN RIGHT INTO F16 TR IEWLANDS EXPRESS WAY, INTO MR93, A M25, TURN RIGHT INTO N2, ALONG N2, I O THE INTERSECTION WITH M19 (UMGEN MGENI ROAD AND CONTINUE AS PER (1	WLANDS EXPRESS WAY, O AN UN-NAMED ROAD TO EE ROAD, RIGHT INTO ALONG MR93, INTO LEFT INTO M21 OFF-RAMP, NI ROAD), LEFT INTO M19,
12.13	M25/MR93 PASSING ALONG B BHEKUZU JUST BEF DRIVE, TU	3, ALONG THE M25, PASSING INANDA POLICE STATION-(II HEKUZULU DRIVE, TURN LE JLU DRIVE OR TURNING LEF ORE ETHEMBENI BUTCHER	NI/ NONHLANHLA'S PLACE FROM EMTSH G THE TRAFFIC CIRCLE, INTO NEWLAND NTO EMASTEBHISINI OR TURN LEFT INT FT INTO A ROAD LEADING TO NAMIBIA A T INTO ITHENDE DRIVE PASSING THE F Y, ALONG THIS ROAD UNTIL THE T-JUNG DRIVE, RIGHT INTO P138 AND PROCEE	S EXPRESS WAY (P138), O BHEKUZULU DRIVE, AND RETURN TURNING TO IRST LEFT, TURNING LEFT CTION WITH BHEKUZULU
12.14	INTO KW/ OFF-RAM UMHLAN	AMASHU HIGHWAY (M25), AL P TO THE M41, RIGHT INTO GA ROCKS DRIVE, LEFT INTO	S :FROM EMTSHEBHENI TAXI RANK ON ONG THE M25, LEFT INTO THE N2, ALON THE M41, ALONG THE M41, LEFT INTO A O UMHLANGA ROCKS DRIVE, INTO LIGH <sup>-</sup> XI RANK ON TANAGER WAY.	NG THE N2, LEFT INTO AN N OFF-RAMP TO

		<b>transport</b> Department: Transport Province of KwaZulu-Nata	1	GAZETTE LGKZNG71-2018-JAN REGION: ALL
12.15	INTO MRS ALONG T CENTENA INTO SOL RETURN 4.1. FROM STARTING 4.2. FROM (N3) AND 5. FROM	93, ALONG MR93, INTO KW HE N2, LEFT INTO THE N3 ( ARY ROAD AND PROCEED DIERS WAY AND PROCEE ROUTES: If CENTENARY ROAD TAXI G POINT ALONG THE SAME If SOLDIERS WAY TAXI RAM RETURN TO THE STARTIN ANY OF THE ABOVE STARTIN	NK INTO PINE STREET AND PROCEED T	TURN RIGHT INTO THE N2, UTCH ROAD ? (LEFT INTO (INTO ALICE STREET, RIGHT RETURN AS FOLLOWS: Y, M3 AND RETURN TO TO THE WESTERN FREEWAY COAST ROAD:
12.16	FROM EM ALONG T INTO THE UMHLANG TAXI RAN RETURN	TSHEBHENI TAXI RANK OF HE M25, LEFT INTO THE N2 M41, ALONG THE M41, LE GA ROCKS DRIVE, INTO LIC IK IN TANAGER WAY.	ONTINUE AS PER(1.4) OR (1.5) ABOVE. N M25/MR93, ALONG MR93, INTO KWAM 2, ALONG THE N2, LEFT INTO AN OFF-R. FT INTO AN OFF-RAMP TO UMHLANGA GHTHOUSE ROAD, LEFT INTO TANAGEF	AMP TO THE M41, RIGHT ROCKS DRIVE, LEFT INTO
	FROM AN DRIVE, R ALTERNA RIGHT IN INTO THE INTO MRS ALTERNA UMHLANG	I APPROVED TAXI RANK IN IGHT INTO LIGHTHOUSE R TE 1 TO THE ON-RAMP TO THE OFF-RAMP TO KWAMASH 93, AND PROCEED TO EMT TE 2 GA ROCKS DRIVE, RIGHT II	TANAGER WAY, ALONG TANAGER WAY OAD, INTO UMHLANGA ROCKS DRIVE, M41, ALONG THE M41, LEFT INTO THE I U HIGHWAY (M25), RIGHT INTO KWAMA SHEBHENI TAXI RANK ON M25/MR93. NTO BLACKBURN ROAD, RIGHT INTO N	N2, ALONG THE N2, LEFT ASHU HIGHWAY, ALONG M25, ORTH COAST ROAD, INTO
	RANK ON RESTRIC NO SETT	I M25/MR93. TION ING DOWN OF PASSENGEF	G THE M25, INTO MR93 AND PROCEED RS ON UMHLANGA ROCKS DRIVE AND I DROPPED OFF ONLY ON FORWARD LE	BLACKBURN ROAD ON
12.17	ALONG M ROAD, TL	125, TURN RIGHT INTO KWA JRNING RIGHT BEFORE DE	SHAYAZAFE: FROM EMTSHEBHENI TA) AMSHAYAZAFE (OLD CASSIM STORE), F PART, PROCEED ALONG THE NARROW DCEED AS IN (1.4) OR (1.5) ABOVE.	PROCEED ALONG THAT
12.18	M25, PAS LEADING GROUND THE T-JU	SING SHEMBE MEMEORIA TO THE OLD PUTCO DEPC , CONTINEU PASSING KWA	SAWOTIFROM: EMTSHEBHENI TAXI RA L/KWAMAWULA, TURN LEFT INTO A RO ORT, ALONG THIS ROAD TURNING LEFT SAWOTI, AT THE T-JUNCTION TURN RI WESTHAM DRIVE, TURN RIGHT PASSII	AD OPPOSITE THE ROAD JUST AFTER THE SPORTS GHT PROCEEDING UNTIL
12.19	NGOQOK FROM TH CIRCLE, HIGHWAY RAMP, LE WAY AND	TURNING RIGHT INTO M27, ((M25), TURN RIGHT INTO I EFT INTO M21, INTO SEA CO PROCEED TO SOLDIER'S	GOQOKAZI. TSHEBHENI TAXI RANK ON MR25/MR93 ALONG M27, LEFT INTO MR93/M25, AL N2, ALONG THE N2, TURN LEFT INTO TH DW LAKE ROAD, RIGHT INTO NORTH CO WAY TAXI RANK, OR RIGHT INTO LEOP RY ROAD AND PROCEED TO CENTENA	ONG M25, INTO KWA-MASHU HE M21 (INANDA ROAD)OFF- OAST ROAD, INTO SOLDIER'S POLD STREET, RIGHT INTO

	<b>transport</b> Department:         Transport         Province of KwaZulu-Natal	GAZETTE LGKZNG71-2018-JAN REGION: ALL
12.20	1.5 EMTSHEBHENI TO DURBAN VIA CONGO INANDA: CONGO TO DURBAN FROM THE STARTING POINT AT EMSTHEBHENI TAXI RANK ON M25/MR93, CIRCLE, TURNING RIGHT INTO M27, ALONG M27, TURNING RIGHT INTO UN PROCEED TO CONGO AND RETURN ALONG THE SAME ROUTE TURNING L TURN LEFT INTO MR93, ALONG MR93, INTO KWAMASHU HIGHWAY (M25), I (R12), INTO UMGENI ROAD,-(INTO SOLDIER'S WAY AND PROCEED TO SOLI (RIGHT INTO LEOPOLD STREET, RIGHT INTO WARWICK AVENUE, INTO CE PROCEED TO CENTENARY ROAD TAXI RANK). ALTERNATIVELY UMGENI ROAD,-(LEFT INTO ARGYLE ROAD, RIGHT INTO BRICKHILL ROAD, INTO BAY TERRACE, RIGHT INTO STANGER STREET, LEFT INTO ORDNANG SOLDIER'S WAY, RIGHT INTO QUEEN STREET, RIGHT INTO FIELD STREET SOLDIER'S WAY TAXI RANK).SOLDIER'S WAY, RIGHT INTO FIELD STREET LEFT INTO LEOPOLD STREET, RIGHT INTO WARWICK AVENUE, INTO CENT TO CENTENARY ROAD TAXI RANK. SOLDIER'S WAY, RIGHT INTO PINE STR LEFT INTO LEOPOLD SREET, RIGHT INTO WARWICK AVENUE, INTO CENT TO CENTENARY ROAD TAXI RANK. RIGHT INTO LEOPOLD STREET, RIGHT INTO PINE STR LEFT INTO LEOPOLD SREET, RIGHT INTO WARWICK AVENUE, INTO CENT TO CENTENARY ROAD TAXI RANK. RIGHT INTO LEOPOLD STREET, RIGHT RIGHT INTO ALICE STREET, RIGHT INTO SOLDIER'S WAY AND PROCEED T RANK.	I-NAMED ROAD AND LEFT INTO M27, ALONG M27, NTO NORTH COAST ROAD DIER'S WAY TAXI RANK), OR NTENARY ROAD, AND INTO POINT ROAD, RIGHT CE ROAD, LEFT INTO AND PROCEED TO T, INTO RUSSEL STREET, FENARY ROAD AND PROCEED REET, INTO RUSSEL STREET, ENARY ROAD AND PROCEED INTO WARWICK AVENUE,
12.21	FROM INANDA TO POINTS WITHIN PROVINCE OF KZN ONLY, NO PICKING UP OR SETTING DOWN OF PASSENGERS EN ROUTE	
12.22	FROM EMTSHEBHENI TAXI RANK ON MR25/MR93, ALONG MR93, AROUND TURNING RIGHT INTO M27, AND PROCEED TO AMATIKWE(SS), AND RETUF INTO MR93, ALONG MR93, INTO KWAMASHU HIGHWAY(M25), ALONG M25, LEFT INTO INANDA ROAD (M21) OFF-RAMP, LEFT INT INTO INANDA ROAD, SEA COW LAKE ROAD, RIGHT INTO NORTH COAST ROAD, INTO UMGENI R	RN ALONG M27, TURN LEFT RIGHT INTO N2, ALONG N2, ALONG INANDA ROAD, INTO
12.23	FROM KWAMASHU TO JOHANNESBURG DIRECT RETURN	

			<b>transport</b> Department: Transport Province of KwaZulu-Natal		<b>GAZETTE</b> LGKZNG71-2018-JAN REGION: ALL
1)	Ар	plication N	lumber: APP0095308	2)	Gazette Number: LGKZNG71-2018-JAN
3)	ID	plicant: M NO. 54122 sociation:		4)	Applicant Address: C274 NEWTOWN UMSHADO ROAD INANDA 4310
5)			nce Holder: NOT APPLICABLE APPLICABLE	6)	Existing Licence Holder Address: NOT APPLICABLE
7)	Ту	pe of appli	cation: NEW OPERATING LICENCE	8)	Operating Licence Number: NOTAVAILABLE
9)	Ve	hicle Type	: MINIBUS	10)	1 X 15 (SEATED) + 0 (STANDING)
11)	Re	gion: GRE	ATER NORTH		
12.1		FROM DU	RBAN TO EASTLONDON DIRECT RETURN		
12.2		FROM DU	RBAN TO EAST LONDON DIRECT RETURN		
12.3		from inand	a ( DURBAN) TO JOHANNESBURG		
12.4		FROM INA	NDA ( DURBAN ) TO JOHANNESBURG		
12.5		RETURN I	ROUTES: DURBAN TO INANDA (EMTSHEBH	IENI T	AXI RANK)
		UMGENI PROCEEE FORWARI OR 3.2. RIGH <sup>-</sup> ALONG TH	) TO EMTSHÉBHENI TAXI RANK AND TO AI D JOURNEY. T INTO FIELD STREET, LEFT INTO LEOPOLI	NTO P NY OF D STF NG TH	WAMASHU HIGHWAY (M25), INTO MR93 AND THE STARTING POINTS MENTIONED IN THE REET, INTO CANNONGATE ROAD INTO THE N3, E N2, LEFT INTO KWAMASHU HIGHWAY (M25),
12.6		FROM CE	NTENARY ROAD TAXI RANK.		
		ROAD, IN <sup>-</sup> EMTSHEB	TO MARKET ROAD, LEFT INTO ALICE STRE TO NORTH COAST ROAD, INTO KWAMASHI SHENI TAXI RANK AND TO ANY OF THE STA IN REVERSE.	U HIG	
		OR			
		ROAD, IN	TO THE N3 ALONG THE N3 (WEST BOUND). HU HIGHWAY (M25), ALONG THE M25 AND	, INTC	HT INTO LEOPOLD STREET, INTO CANONGATE THE N2 ALONG THE N2, LEFT INTO EED A IN (1.5) ABOVE IN REVERSE TO THE
12.7	-	THE MR93			N:VIA NORTH COAST ROAD:INTO MR93,ALONG 5,INTO NORTH COAST ROAD, INTO UMGENI
12.8		1. MTSEB	HENI TO DURBAN VIA EKUKHANYENI.		
		FROM EM CIRCLE, F RETURN / ALONG M LEFT INTO	ALONG M27, TURNING LEFT INTO MR93, AL	ALÓN LONG NG LE AD, RI	IG M27 AND PROCEED INTO EKUKHANYENI, MR93, INTO KWAMASHU HIGHWAY(M25), EFT AT THE OFF-RAMP TO M21(INANDA ROAD), GHT INTO NORTH COAST ROAD, INTO

		<b>transport</b> Department: Transport Province of KwaZulu-Natal		<b>GAZETTE</b> LGKZNG71-2018-JAN REGION: ALL
12.9	FROM EM ALONG M RETURN HIGHWAY	127, PASSING HLOLOHOLO A TO M27, ALONG M27, LEFT IN ((M25), ALONG M25, RIGHT IN ROAD, ALONG INANDA ROAD	MR25/MR93, AROUND THE CIRCLE, TUR ND PROCEED ALONG ALONG ROAD TO ITO MR93, ALONG MR93, INTO MR936, I ITO THE N2, LEFT INTO INANDA ROAD(I , INTO SEA COW LAKE ROAD, RIGHT IN AS PER (1.4) OR (1.5) BELOW.	NYONI THWELENYE, AND NTO KWAMASHU M21) OFF-RAMP, LEFT INTO
12.10	FROM TH CIRCLE, F (D138), AI	E STARTING POINT AT EMST PROCEED STRAIGHT PASSIN LONG NEWLANDS EXPRESS ENI) STORE TO EMEPHENI.	HOBENI (INANDA) / GWALA'S HOUSE HABHENI TAXI RANK ON M25/MR93, AL IG INANDA POLICE STATION, ALONG NE WAY, TURNING LEFT INTO DALMENY R	EWLANDS EXPRESS WAY
	NEWLANI INTO MRS N2,LEFT I ROAD, RI OFF-RAM AND CON	DS EXPRESS WAY TO GWAL 03, ALONG MR93, INTO KWAM NTO M25 OFF-RAMP, (LEFT I GHT INTO NORTH COAST RC P, TURN LEFT INTO M19 (UM ITINUE AS PER (1.4) OR (1.5).	EFT INTO NEWLANDS EXPRESS WAY, I A'S HOUSE AND RETURN ALONG NEWL IASHU HIGHWAY (M25), ALONG M25, RI NTO M21 (INANDA ROAD), ALONG M21, DAD, RIGHT INTO NORTH COAST ROAD GENI ROAD) INTO UMGENI ROAD (R102	ANDS EXPRESS WAY, GHT INTO N2, ALONG INTO SEA COW LAKE OR PROCEED ALONG THE
12.11	FROM TH INTO NEV CONTINU ALONG T TURN LEI CONTINU	VLANDA EXPRESS WAY (P13 E ALONG THE ROADP138, TU HE ROAD TURNING RIGHT IN FT NEAR THE OLD POST OFF E PASSING VUSUKUKHANY O UNTIL THE T-JUNCTION WI	ENI ON M25/MR93, ALONG MR93 PASSII 8), ALONG P138, TURING RIGHT AFTER JRNING RIGHT AFTER PASSING EMAST TO OLD MACHOBENI ROAD, ALONG OL ICE BUILDING AND CONTINUE PASSING PRIMARY SCHOOL. AT THE T-JUNCTIC TH M27 AND PROCEED TO EMTSHEBHE	PASSING EMASTEBHENI, EBHISINI, CONTINUE D MACHOBENI ROAD, G ZIMELENI STORE DN WITH M27 AND
12.12	NAMIBIA FROM TH CIRCLE, F TURNING NAMIBIA, NEWLANI KWAMAS CONTINU	PROCEED STRAIGHT PASSIN INTO F16 TREE ROAD, ALON CONTINUE ALONG AN UN-NA DS EXPRESS WAY, ALONG N HU HIGHWAY (M25), ALONG E ALONG THE OFF-RAMP TC	BIA (INANDA): GHEBHENI TAXI RANK ON M25/MR93, AL IG INANDA POLICE STATION, ALONG NE IG F16 TREE ROAD, TURNING LEFT INT AMED ROAD, TURN RIGHT INTO F16 TR EWLANDS EXPRESS WAY, INTO MR93, M25, TURN RIGHT INTO N2, ALONG N2, D THE INTERSECTION WITH M19 (UMGE MGENI ROAD AND CONTINUE AS PER (	EWLANDS EXPRESS WAY, O AN UN-NAMED ROAD TO EE ROAD, RIGHT INTO ALONG MR93, INTO LEFT INTO M21 OFF-RAMP, NI ROAD), LEFT INTO M19,
12.13	M25/MR93 PASSING ALONG B BHEKUZU JUST BEF DRIVE, TU	3, ALONG THE M25, PASSING INANDA POLICE STATION-(II HEKUZULU DRIVE, TURN LEF JLU DRIVE OR TURNING LEF ORE ETHEMBENI BUTCHER	NI/ NONHLANHLA'S PLACE FROM EMTS THE TRAFFIC CIRCLE, INTO NEWLAND TO EMASTEBHISINI OR TURN LEFT IN T INTO A ROAD LEADING TO NAMIBIA / I INTO ITHENDE DRIVE PASSING THE F Y, ALONG THIS ROAD UNTIL THE T-JUN DRIVE, RIGHT INTO P138 AND PROCEE	DS EXPRESS WAY (P138), TO BHEKUZULU DRIVE, AND RETURN TURNING TO IRST LEFT, TURNING LEFT CTION WITH BHEKUZULU
12.14	INTO KW/ OFF-RAM UMHLAN	AMASHU HIGHWAY (M25), AL P TO THE M41, RIGHT INTO <sup>-</sup>	S :FROM EMTSHEBHENI TAXI RANK ON ONG THE M25, LEFT INTO THE N2, ALO THE M41, ALONG THE M41, LEFT INTO A O UMHLANGA ROCKS DRIVE, INTO LIGH KI RANK ON TANAGER WAY.	NG THE N2, LEFT INTO AN

		transport		GAZETTE
R	XX	Transport		LGKZNG71-2018-JAN
AND NO.	IKUME SASHE	Province of KwaZulu-Nata	I	REGION: ALL
12.15	INTO MR9 ALONG TI CENTENA INTO SOL RETURN 4.1. FROM STARTING 4.2. FROM (N3) AND 5. FROM INTO MR9	03, ALONG MR93, INTO KW/ HE N2, LEFT INTO THE N3 ( ARY ROAD AND PROCEED DIERS WAY AND PROCEEI ROUTES: A CENTENARY ROAD TAXI S POINT ALONG THE SAME A SOLDIERS WAY TAXI RAM RETURN TO THE STARTIN ANY OF THE ABOVE START D3, ALONG THE MR93, INTC	IK INTO PINE STREET AND PROCEED TO	JRN RIGHT INTO THE N2, TCH ROAD ? (LEFT INTO NTO ALICE STREET, RIGHT TURN AS FOLLOWS: , M3 AND RETURN TO O THE WESTERN FREEWAY OAST ROAD:
12.16	ALONG TI INTO THE UMHLANG TAXI RAN RETURN I UMHLANG FROM AN DRIVE, RI ALTERNA RIGHT IN INTO THE INTO MRS ALTERNA UMHLANG KWAMAS	HE M25, LEFT INTO THE N2 M41, ALONG THE M41, LEI GA ROCKS DRIVE, INTO LIG K IN TANAGER WAY. ROUTE: GA ROCKS TO EMTSHEBHE APPROVED TAXI RANK IN GHT INTO LIGHTHOUSE RO TTE 1 TO THE ON-RAMP TO THE OFF-RAMP TO KWAMASH 3, AND PROCEED TO EMT TE 2 GA ROCKS DRIVE, RIGHT IN HU HIGHWAY (M25), ALONG	N M25/MR93, ALONG MR93, INTO KWAMA , ALONG THE N2, LEFT INTO AN OFF-RA FT INTO AN OFF-RAMP TO UMHLANGA R HTHOUSE ROAD, LEFT INTO TANAGER ANAGER WAY, ALONG TANAGER WAY DAD, INTO UMHLANGA ROCKS DRIVE, M41, ALONG THE M41, LEFT INTO THE N J HIGHWAY (M25), RIGHT INTO KWAMAS SHEBHENI TAXI RANK ON M25/MR93. NTO BLACKBURN ROAD, RIGHT INTO NO G THE M25, INTO MR93 AND PROCEED T	MP TO THE M41, RIGHT OCKS DRIVE, LEFT INTO WAY TO THE APPROVED , RIGHT INTO LAGOON 2, ALONG THE N2, LEFT SHU HIGHWAY, ALONG M25, RTH COAST ROAD, INTO
	RESTRIC <sup>®</sup> NO SETTI	NG DOWN OF PASSENGER	RS ON UMHLANGA ROCKS DRIVE AND BI DROPPED OFF ONLY ON FORWARD LEC	
12.17	PUTCO D ALONG M ROAD, TU	DEPORT TO DURBAN VIA M 25, TURN RIGHT INTO KWA IRNING RIGHT BEFORE DE	SHAYAZAFE: FROM EMTSHEBHENI TAXI MSHAYAZAFE (OLD CASSIM STORE), PF PART, PROCEED ALONG THE NARROW DCEED AS IN (1.4) OR (1.5) ABOVE.	RANK ON M25/MR93, ROCEED ALONG THAT
12.18	M25, PAS LEADING GROUND THE T-JU	SING SHEMBE MEMEORIAI TO THE OLD PUTCO DEPC , CONTINEU PASSING KWA	SAWOTIFROM: EMTSHEBHENI TAXI RAN L/KWAMAWULA, TURN LEFT INTO A ROA RT, ALONG THIS ROAD TURNING LEFT SAWOTI, AT THE T-JUNCTION TURN RIG WESTHAM DRIVE, TURN RIGHT PASSING	D OPPOSITE THE ROAD JUST AFTER THE SPORTS HT PROCEEDING UNTIL
12.19	1.4 MTSH	EBHENI TO DURBAN VIA N	GOQOKAZI.	
	FROM TH CIRCLE, 1 HIGHWAY RAMP, LE WAY AND	FURNING RIGHT INTO M27, (M25), TURN RIGHT INTO N FT INTO M21, INTO SEA CO PROCEED TO SOLDIER'S	TSHEBHENI TAXI RANK ON MR25/MR93, ALONG M27, LEFT INTO MR93/M25, ALO I2, ALONG THE N2, TURN LEFT INTO THI DW LAKE ROAD, RIGHT INTO NORTH CO. WAY TAXI RANK, OR RIGHT INTO LEOPO RY ROAD AND PROCEED TO CENTENAR	NG M25, INTO KWA-MASHU E M21 (INANDA ROAD)OFF- AST ROAD, INTO SOLDIER'S DLD STREET, RIGHT INTO

		<b>transport</b> Department: Transport Province of KwaZulu-Natal		GAZETTE LGKZNG71-2018-JAN REGION: ALL
12.20	CONGO T FROM TH CIRCLE, T PROCEEL TURN LEF (R12), INT (RIGHT IN PROCEEL ALTERNA UMGENI F INTO BAY SOLDIER' SOLDIER' SOLDIER' LEFT INTO TO CENT	FURNING RIGHT INTO M27, ALC TO CONGO AND RETURN ALC TO INTO MR93, ALONG MR93, IF O UMGENI ROAD,-(INTO SOLD ITO LEOPOLD STREET, RIGHT D TO CENTENARY ROAD TAXI I TIVELY ROAD,-(LEFT INTO ARGYLE RO TERRACE, RIGHT INTO QUEEN ST S WAY, RIGHT INTO QUEEN ST S WAY TAXI RANK).SOLDIER'S D LEOPOLD STREET, RIGHT INT ENARY ROAD TAXI RANK. SOL D LEOPOLD SREET, RIGHT INT ENARY ROAD TAXI RANK. RIGH	EBHENI TAXI RANK ON M25/MR93, ALC ONG M27, TURNING RIGHT INTO UN-NA ONG THE SAME ROUTE TURNING LEF ITO KWAMASHU HIGHWAY (M25), INTO IER'S WAY AND PROCEED TO SOLDIE INTO WARWICK AVENUE, INTO CENTE	AMED ROAD AND T INTO M27, ALONG M27, D NORTH COAST ROAD R'S WAY TAXI RANK), OR ENARY ROAD, AND TO POINT ROAD, RIGHT ROAD, LEFT INTO D PROCEED TO ITO RUSSEL STREET, ARY ROAD AND PROCEED T, INTO RUSSEL STREET, RY ROAD AND PROCEED TO WARWICK AVENUE,
12.21		ANDA TO POINTS WITHIN PROV NG UP OR SETTING DOWN OF		
12.22	TURNING	RIGHT INTO M27, AND PROCE 93, ALONG MR93, INTO KWAMA 0 INANDA ROAD (M21) OFF-RA	25/MR93, ALONG MR93, AROUND THE ED TO AMATIKWE(SS), AND RETURN / SHU HIGHWAY(M25), ALONG M25, RIG MP, LEFT INT INTO INANDA ROAD, ALO RTH COAST ROAD, INTO UMGENI ROAI	ALONG M27, TURN LEFT HT INTO N2, ALONG N2, DNG INANDA ROAD, INTO
12.23	FROM KW	AMASHU TO JOHANNESBURG	DIRECT RETURN	

			<b>transport</b> Department: Transport Province of KwaZulu-Natal		<b>GAZETTE</b> LGKZNG71-2018-JAN REGION: ALL
1)	Ар	plication N	lumber: APP0094676	2)	Gazette Number: LGKZNG71-2018-JAN
3)	IJр	<b>NO</b> . 47012	DB NDIMANDE 35554085 NOT AVAILABLE	4)	Applicant Address: PO BOX 266 GINGINDLOVU 3800
5)			nce Holder: NOT APPLICABLE PPLICABLE	6)	Existing Licence Holder Address: NOT APPLICABLE
7)	Ту	pe of appli	cation: NEW OPERATING LICENCE	8)	<b>Operating Licence Number:</b> NOTAVAILABLE
9)	Ve	hicle Type	OTHER	10)	1 X 0 (SEATED)
11)	Re	gion: UTH	UNGULU		
12.1		SCHOLAR	S AND THEIR PERSONAL EFFECTS:		
		AND TRAN FROM DO MFEKA, D PLAZA, JC GINGINDL TURN RIG PROCEEE RIGHT TO PRIMARY ESHOWE MELMOTH OVERHEA THE AFTE	NSPORT THEM TO VARIOUS SCHOOLS WIT KODWANE RESERVE, DRIVING ON AMATH LIWAYINJA, DOKODWENI AND POLA PARK DIN R66 TOWARDS GINGINDLOVU. AT GING OVU OPPOSITE POST OFFICE. HT AND TAKE RIGHT TO NAICKERVILLE R D TO R66. AT NYEZANE COLLECT OTHER C JOHN ROSS STREET AND THEN TURN LE OFF- LOAD SOME CHILDREN AND PROCE HIGH AND CRISTIAN CENTRE. FROM THEF I ROAD AND TURN LEFT TO R66 AND OFF ID BRIDGE. FROM THERE BACK TO DOKOL	THIN ( (ULU BUS BINDL OAD A CHILDI FT TC ED TH RE PR LOAD DWEN	BEACH ROAD, PICKING UP CHILDREN AT NO 4, STOPS. AFTER PASSING DOKODWENI TOLL OVU TURN LEFT AND TURN RIGHT TO AND COLLECT CHILDREN. FROM THERE REN AND PROCEED TO ESHOWE AND TURN DESHOWE MAIN STREET. AT ESHOWE IROUGH DLINZA FOREST AND OFF LOAD AT COCEED TO KANGELA STREET, CROSS SUNNYDALE CHILDREN UNDER THE
			RE THE PICK UP POINTS.	ING H	RIP EAGEPT THAT THE MORINING DROP OFF

	<b>transport</b> Department:         Transport         Province of KwaZulu-Natal		<b>GAZETTE</b> LGKZNG71-2018-JAN REGION: ALL		
1)	Application Number: APP0095313	2)	Gazette Number: LGKZNG71-2018-JAN		
	Applicant: OG KHUBONE ID NO. 5904100973088 Association: INANDA TAXI OWNERS ASSOCIATION	4)	Applicant Address: 230 SLINGER ROAD NEWLANDS EAST 4037		
	Existing Licence Holder: NOT APPLICABLE ID NO. NOT APPLICABLE	6)	Existing Licence Holder Address: NOT APPLICABLE		
7)	Type of application: NEW OPERATING LICENCE	8)	Operating Licence Number: NOTAVAILABLE		
9)	Vehicle Type: MINIBUS	10)	1 X 14 (SEATED) + 0 (STANDING)		
11)	Region: GREATER NORTH				
12.1	FROM DURBAN TO EASTLONDON DIRECT RETUR	RN			
12.2	FROM DURBAN TO EAST LONDON DIRECT RETUR	RN			
12.3	from inanda ( DURBAN) TO JOHANNESBURG				
12.4	FROM INANDA ( DURBAN ) TO JOHANNESBURG				
12.5	RETURN ROUTES: DURBAN TO INANDA (EMTSHE	BHENI T	TAXI RANK)		
	<ul> <li>3.1. FROM SOLDIERS WAY TAXI RANK, RIGHT INT UMGENI ROAD (R102) INTO NORTH COAST ROAD PROCEED TO EMTSHEBHENI TAXI RANK AND TO FORWARD JOURNEY.</li> <li>OR</li> <li>3.2. RIGHT INTO FIELD STREET, LEFT INTO LEOP ALONG THE N3 (WEST BOUND ), INTO THE N2, AL ALONG THE M25AND PROCEED AS IN (1.4.) ABOV</li> </ul>	D, INTO I D ANY OF OLD STF ONG TH	KWAMASHU HIGHWAY (M25), INTO MR93 AND F THE STARTING POINTS MENTIONED IN THE REET, INTO CANNONGATE ROAD INTO THE N3, HE N2, LEFT INTO KWAMASHU HIGHWAY (M25),		
12.6	FROM CENTENARY ROAD TAXI RANK.		VERSE TO THE STARTING FOUNT.		
	RIGHT INTO MARKET ROAD, LEFT INTO ALICE ST ROAD, INTO NORTH COAST ROAD, INTO KWAMAS EMTSHEBHENI TAXI RANK AND TO ANY OF THE S JOURNEY IN REVERSE.	SHU HIG	GHWAY (M25) INTO M93, PROCEED TO		
	OR				
	RIGHT INTO MARKET ROAD, ALONG MARKET ROAD, RIGHT INTO LEOPOLD STREET, INTO CANONGATE ROAD, INTO THE N3 ALONG THE N3 (WEST BOUND), INTO THE N2 ALONG THE N2, LEFT INTO KWAMASHU HIGHWAY (M25), ALONG THE M25 AND PROCEED A IN (1.5) ABOVE IN REVERSE TO THE STARTING.				
12.7	FROM ANY OF THE ABOVE STARTING POINTS TO THE MR93, INTO KWAMASUH HIGHWAY (M25) ALC ROAD AND CONTINUE AS PER (1.4)OR(1.5).				
12.8	1. MTSEBHENI TO DURBAN VIA EKUKHANYENI.				
	1.1 EKUKHANYENI TO DURBAN FROM EMTSHEBHENI TAXI RANK(DESPATCHING CIRCLE, PROCEED AND TURNING RIGHT INTO M2 RETURN ALONG M27, TURNING LEFT INTO MR93, ALONG M25, RIGHT INTO N2, ALONG THE N2, TUF LEFT INTO INANDA ROAD, INTO SEA COW LAKE F UMGENI ROAD AND CONTINUE AS PER(1.4) OR (1 ROUTE.	27, ALÓN , ALONG RNING LI ROAD, R	NG M27 AND PROCEED INTO EKUKHANYENI, 6 MR93, INTO KWAMASHU HIGHWAY(M25), EFT AT THE OFF-RAMP TO M21(INANDA ROAD), RIGHT INTO NORTH COAST ROAD, INTO		

		transport Department: Transport Province of KwaZulu-Natal		GAZETTE LGKZNG71-2018-JAN REGION: ALL
12.9	FROM EM ALONG M RETURN HIGHWAY INANDA F	127, PASSING HLOLOHOLO A TO M27, ALONG M27, LEFT I ((M25), ALONG M25, RIGHT I ROAD, ALONG INANDA ROAI	MR25/MR93, AROUND THE CIRCLE, TUP AND PROCEED ALONG ALONG ROAD TO INTO MR93, ALONG MR93, INTO MR936, INTO THE N2, LEFT INTO INANDA ROAD( D, INTO SEA COW LAKE ROAD, RIGHT IN AS PER (1.4) OR (1.5) BELOW.	O NYONI THWELENYE, AND INTO KWAMASHU (M21) OFF-RAMP, LEFT INTO
12.10	FROM TH CIRCLE, F (D138), AI (ETHEMB	E STARTING POINT AT EMS PROCEED STRAIGHT PASSI LONG NEWLANDS EXPRESS ENI) STORE TO EMEPHENI.	CHOBENI (INANDA) / GWALA'S HOUSE STHABHENI TAXI RANK ON M25/MR93, AL NG INANDA POLICE STATION, ALONG N S WAY, TURNING LEFT INTO DALMENY F	EWLANDS EXPRESS WAY
	NEWLANI INTO MR9 N2,LEFT I ROAD, RI OFF-RAM	ALMENNY ROAD, TURNING DS EXPRESS WAY TO GWAI 03, ALONG MR93, INTO KWA NTO M25 OFF-RAMP, (LEFT GHT INTO NORTH COAST R	LEFT INTO NEWLANDS EXPRESS WAY, LA'S HOUSE AND RETURN ALONG NEWI MASHU HIGHWAY (M25), ALONG M25, R INTO M21 (INANDA ROAD), ALONG M21, OAD, RIGHT INTO NORTH COAST ROAD MGENI ROAD) INTO UMGENI ROAD (R10) ).	LANDS EXPRESS WAY, IGHT INTO N2, ALONG , INTO SEA COW LAKE OR PROCEED ALONG THE
12.11	FROM TH INTO NEV CONTINU ALONG TI TURN LEF CONTINU	VLANDA EXPRESS WAY (P1 E ALONG THE ROADP138, T HE ROAD TURNING RIGHT I FT NEAR THE OLD POST OF E PASSING VUSUKUKHANY O UNTIL THE T-JUNCTION W	HENI ON M25/MR93, ALONG MR93 PASSI 38), ALONG P138, TURING RIGHT AFTER TURNING RIGHT AFTER PASSING EMAST NTO OLD MACHOBENI ROAD, ALONG OI FICE BUILDING AND CONTINUE PASSIN A PRIMARY SCHOOL. AT THE T-JUNCTIO (ITH M27 AND PROCEED TO EMTSHEBH)	R PASSING EMASTEBHENI, TEBHISINI, CONTINUE LD MACHOBENI ROAD, IG ZIMELENI STORE ON WITH M27 AND
12.12	NAMIBIA FROM TH CIRCLE, F TURNING NAMIBIA, NEWLANI KWAMAS CONTINU	PROCEED STRAIGHT PASSI INTO F16 TREE ROAD, ALO CONTINUE ALONG AN UN-N DS EXPRESS WAY, ALONG I HU HIGHWAY (M25), ALONG E ALONG THE OFF-RAMP T	IBIA (INANDA): SHEBHENI TAXI RANK ON M25/MR93, AL NG INANDA POLICE STATION, ALONG N ONG F16 TREE ROAD, TURNING LEFT INT VAMED ROAD, TURN RIGHT INTO F16 TF NEWLANDS EXPRESS WAY, INTO MR93, M25, TURN RIGHT INTO N2, ALONG N2, O THE INTERSECTION WITH M19 (UMGE UMGENI ROAD AND CONTINUE AS PER (	EWLANDS EXPRESS WAY, FO AN UN-NAMED ROAD TO REE ROAD, RIGHT INTO ALONG MR93, INTO LEFT INTO M21 OFF-RAMP, ENI ROAD), LEFT INTO M19,
12.13	M25/MR93 PASSING ALONG B BHEKUZL JUST BEF DRIVE, TU	3, ALONG THE M25, PASSIN INANDA POLICE STATION-( HEKUZULU DRIVE, TURN LE JLU DRIVE OR TURNING LEF ORE ETHEMBENI BUTCHEF	INI/ NONHLANHLA'S PLACE FROM EMTS G THE TRAFFIC CIRCLE, INTO NEWLANI INTO EMASTEBHISINI OR TURN LEFT IN EFT INTO A ROAD LEADING TO NAMIBIA FT INTO ITHENDE DRIVE PASSING THE F RY, ALONG THIS ROAD UNTIL THE T-JUN J DRIVE, RIGHT INTO P138 AND PROCEE	DS EXPRESS WAY (P138), TO BHEKUZULU DRIVE, AND RETURN TURNING TO FIRST LEFT, TURNING LEFT ICTION WITH BHEKUZULU
12.14	INTO KWA OFF-RAM UMHLANG	AMASHU HIGHWAY (M25), A P TO THE M41, RIGHT INTO GA ROCKS DRIVE, LEFT INT	KS :FROM EMTSHEBHENI TAXI RANK ON LONG THE M25, LEFT INTO THE N2, ALC THE M41, ALONG THE M41, LEFT INTO / O UMHLANGA ROCKS DRIVE, INTO LIGH AXI RANK ON TANAGER WAY.	NG THE N2, LEFT INTO AN AN OFF-RAMP TO



transport

Transport



REGION: ALL

Province of KwaZulu-Natal 12.15 FROM ANY OF THE ABOVE ROUTES IN 1 TO DURBAN: VIA SPHAGHETTI JUNCTION. INTO MR93, ALONG MR93, INTO KWAMASHU HIGHWAY (M25), ALONG M25 TURN RIGHT INTO THE N2, ALONG THE N2, LEFT INTO THE N3 ON RAMP, ALONG THE N3, INTO OLD DUTCH ROAD ? (LEFT INTO CENTENARY ROAD AND PROCEED TO CENTENARY ROAD TAXI RANK) OR (INTO ALICE STREET, RIGHT INTO SOLDIERS WAY AND PROCEED TO SOLDIERS WAY TAXI RANK AND RETURN AS FOLLOWS: **RETURN ROUTES:** 4.1. FROM CENTENARY ROAD TAXI RANK RETURN TO WESTERN FREEWAY, M3 AND RETURN TO STARTING POINT ALONG THE SAME ROUTE IN REVERSE. 4.2. FROM SOLDIERS WAY TAXI RANK INTO PINE STREET AND PROCEED TO THE WESTERN FREEWAY (N3) AND RETURN TO THE STARTING POINT AS IN 4.1 5. FROM ANY OF THE ABOVE STARTING POINTS TO DURBAN : VIA NORTH COAST ROAD: INTO MR93, ALONG THE MR93, INTO KWAMASHU HIGHWAY (M25), ALONG M25, INTO NORTH COAST ROAD, INTO UMGENI ROAD AND CONTINUE AS PER(1.4) OR (1.5) ABOVE. 12.16 FROM EMTSHEBHENI TAXI RANK ON M25/MR93, ALONG MR93, INTO KWAMASHU HIGHWAY (M25), ALONG THE M25, LEFT INTO THE N2, ALONG THE N2, LEFT INTO AN OFF-RAMP TO THE M41, RIGHT INTO THE M41, ALONG THE M41, LEFT INTO AN OFF-RAMP TO UMHLANGA ROCKS DRIVE, LEFT INTO UMHLANGA ROCKS DRIVE, INTO LIGHTHOUSE ROAD, LEFT INTO TANAGER WAY TO THE APPROVED TAXI RANK IN TANAGER WAY. RETURN ROUTE: UMHLANGA ROCKS TO EMTSHEBHENI FROM AN APPROVED TAXI RANK IN TANAGER WAY, ALONG TANAGER WAY, RIGHT INTO LAGOON DRIVE, RIGHT INTO LIGHTHOUSE ROAD, INTO UMHLANGA ROCKS DRIVE, ALTERNATE 1 RIGHT INTO THE ON-RAMP TO THE M41. ALONG THE M41. LEFT INTO THE N2. ALONG THE N2. LEFT INTO THE OFF-RAMP TO KWAMASHU HIGHWAY (M25), RIGHT INTO KWAMASHU HIGHWAY, ALONG M25, INTO MR93, AND PROCEED TO EMTSHEBHENI TAXI RANK ON M25/MR93. AI TERNATE 2 UMHLANGA ROCKS DRIVE, RIGHT INTO BLACKBURN ROAD, RIGHT INTO NORTH COAST ROAD, INTO KWAMASHU HIGHWAY (M25), ALONG THE M25, INTO MR93 AND PROCEED TO EMTSHEBHENI TAXI RANK ON M25/MR93. RESTRICTION NO SETTING DOWN OF PASSENGERS ON UMHLANGA ROCKS DRIVE AND BLACKBURN ROAD ON RETURN LEG, PASSENGERS TO BE DROPPED OFF ONLY ON FORWARD LEG. PUTCO DEPORT TO DURBAN VIA MSHAYAZAFE: FROM EMTSHEBHENI TAXI RANK ON M25/MR93. 12.17 ALONG M25, TURN RIGHT INTO KWAMSHAYAZAFE (OLD CASSIM STORE), PROCEED ALONG THAT ROAD, TURNING RIGHT BEFORE DEPART, PROCEED ALONG THE NARROW ROAD AND RETURN TURNING RIGHT INTO M25 AND PROCEED AS IN (1.4) OR (1.5) ABOVE. PUTCO DEPORT/SPORTS GROUND/SAWOTIFROM: EMTSHEBHENI TAXI RANK ON M25/MR93, ALONG 12.18 M25, PASSING SHEMBE MEMEORIAL/KWAMAWULA, TURN LEFT INTO A ROAD OPPOSITE THE ROAD LEADING TO THE OLD PUTCO DEPORT, ALONG THIS ROAD TURNING LEFT JUST AFTER THE SPORTS GROUND, CONTINEU PASSING KWASAWOTI, AT THE T-JUNCTION TURN RIGHT PROCEEDING UNTIL THE T-JUNCTION WHICH BECOMES WESTHAM DRIVE, TURN RIGHT PASSING THE SPORTS GROUND, TURN LEFT INTO M25. 12.19 1.4 MTSHEBHENI TO DURBAN VIA NGOQOKAZI. NGOQOKAZI TO DURBAN. FROM THE STARTING POINT AT EMTSHEBHENI TAXI RANK ON MR25/MR93, ALONG MR93 AROUND THE CIRCLE, TURNING RIGHT INTO M27, ALONG M27, LEFT INTO MR93/M25, ALONG M25, INTO KWA-MASHU HIGHWAY(M25), TURN RIGHT INTO N2, ALONG THE N2, TURN LEFT INTO THE M21 (INANDA ROAD)OFF-RAMP, LEFT INTO M21, INTO SEA COW LAKE ROAD, RIGHT INTO NORTH COAST ROAD, INTO SOLDIER'S WAY AND PROCEED TO SOLDIER'S WAY TAXI RANK, OR RIGHT INTO LEOPOLD STREET, RIGHT INTO

WARWICK AVENUE, INTO CENTENARY ROAD AND PROCEED TO CENTENARY ROAD TAXI RANK.

		<b>transport</b> Department: Transport Province of KwaZulu-Nata	al	GAZETTE LGKZNG71-2018-JAN REGION: ALL
12.20	CONGO T FROM TH CIRCLE, 1 PROCEEL TURN LEF (R12), INT (RIGHT IN PROCEEL ALTERNA UMGENI F INTO BAY SOLDIER' SOLDIER' SOLDIER' LEFT INTO TO CENTI LEFT INTO TO CENTI	FURNING RIGHT INTO M27 TO CONGO AND RETURI TO INTO MR93, ALONG MR O UMGENI ROAD,-(INTO S ITO LEOPOLD STREET, RI D TO CENTENARY ROAD T TIVELY ROAD,-(LEFT INTO ARGYLI TERRACE, RIGHT INTO A S WAY, RIGHT INTO QUEE S WAY, RIGHT INTO QUEE S WAY TAXI RANK).SOLDI D LEOPOLD STREET, RIGH ENARY ROAD TAXI RANK. D LEOPOLD SREET, RIGH	ISTHEBHENI TAXI RANK ON M25/MR93 , ALONG M27, TURNING RIGHT INTO U N ALONG THE SAME ROUTE TURNING 93, INTO KWAMASHU HIGHWAY (M25), GOLDIER'S WAY AND PROCEED TO SOI GHT INTO WARWICK AVENUE, INTO CE	N-NAMED ROAD AND LEFT INTO M27, ALONG M27, INTO NORTH COAST ROAD LDIER'S WAY TAXI RANK), OR ENTENARY ROAD, AND O, INTO POINT ROAD, RIGHT ICE ROAD, LEFT INTO T AND PROCEED TO IT, INTO RUSSEL STREET, ITENARY ROAD AND PROCEED REET, INTO RUSSEL STREET, ENARY ROAD AND PROCEED I INTO WARWICK AVENUE,
12.21		ANDA TO POINTS WITHIN F NG UP OR SETTING DOWN	PROVINCE OF KZN ONLY, N OF PASSENGERS EN ROUTE	
12.22	TURNING	RIGHT INTO M27, AND PR 93, ALONG MR93, INTO KW O INANDA ROAD (M21) OFI	N MR25/MR93, ALONG MR93, AROUND OCEED TO AMATIKWE(SS), AND RETU /AMASHU HIGHWAY(M25), ALONG M25, F-RAMP, LEFT INT INTO INANDA ROAD NORTH COAST ROAD, INTO UMGENI F	JRN ALONG M27, TURN LEFT , RIGHT INTO N2, ALONG N2, , ALONG INANDA ROAD, INTO
12.23	FROM KW	AMASHU TO JOHANNESB	URG DIRECT RETURN	

	Departmen Transport Province o				<b>GAZETTE</b> LGKZNG71-2018-JAN REGION: ALL
1)	Application Number: API	P0095315	2)	Gazette Number: LG	KZNG71-2018-JAN
	Applicant: BA MNGOMA D NO. 4712255270080 Association: INANDA TA	XI OWNERS ASSOCIATION	4)	Applicant Address: 216 GWALA STREET LAMONTVILLE 4027	-
	Existing Licence Holder: D NO. NOT APPLICABLE		6)	Existing Licence Ho NOT APPLICABLE	lder Address:
7)	Type of application: NEV	OPERATING LICENCE	8)	Operating Licence N	lumber: NOTAVAILABLE
9)	/ehicle Type: MINIBUS		10)	1 X 16 (SEATED) + 0	(STANDING)
11)	Region: GREATER NORT	н			
12.1	FROM DURBAN TO E	ASTLONDON DIRECT RETU	RN		
12.2	FROM DURBAN TO E	AST LONDON DIRECT RETU	JRN		
12.3	from inanda ( DURBAN	) TO JOHANNESBURG			
12.4	FROM INANDA ( DURI	BAN ) TO JOHANNESBURG			
12.5	RETURN ROUTES: DI	JRBAN TO INANDA (EMTSH	EBHENI T	AXI RANK)	
	<ul> <li>3.1. FROM SOLDIERS WAY TAXI RANK, RIGHT INTO FIELD STREET, INTO ALBERT STREET, INTO UMGENI ROAD (R102) INTO NORTH COAST ROAD, INTO KWAMASHU HIGHWAY (M25), INTO MR93 AND PROCEED TO EMTSHEBHENI TAXI RANK AND TO ANY OF THE STARTING POINTS MENTIONED IN THE FORWARD JOURNEY.</li> <li>OR</li> <li>3.2. RIGHT INTO FIELD STREET, LEFT INTO LEOPOLD STREET, INTO CANNONGATE ROAD INTO THE N3, ALONG THE N3 (WEST BOUND ), INTO THE N2, ALONG THE N2, LEFT INTO KWAMASHU HIGHWAY (M25),</li> </ul>				Y (M25), INTO MR93 AND NTS MENTIONED IN THE GATE ROAD INTO THE N3, AMASHU HIGHWAY (M25),
12.6	FROM CENTENARY R	PROCEED AS IN (1.4.) ABO	VE IN RE	VERSE TO THE STAR	TING POINT.
12.0	RIGHT INTO MARKET ROAD, INTO NORTH (	ROAD, LEFT INTO ALICE S COAST ROAD, INTO KWAMA RANK AND TO ANY OF THE	ASHU HIG	HWAY (M25) INTO M9	3, PROCEED TO
	OR				
	RIGHT INTO MARKET ROAD, ALONG MARKET ROAD, RIGHT INTO LEOPOLD STREET, INTO CANONGATE ROAD, INTO THE N3 ALONG THE N3 (WEST BOUND), INTO THE N2 ALONG THE N2, LEFT INTO KWAMASHU HIGHWAY (M25), ALONG THE M25 AND PROCEED A IN (1.5) ABOVE IN REVERSE TO THE STARTING.				
12.7	THE MR93, INTO KWA	BOVE STARTING POINTS TO MASUH HIGHWAY (M25) AL E AS PER (1.4)OR(1.5).			
12.8	1. MTSEBHENI TO DU	RBAN VIA EKUKHANYENI.			
	1. MTSEBHENI TO DURBAN VIA EKUKHANYENI.         1.1 EKUKHANYENI TO DURBAN         FROM EMTSHEBHENI TAXI RANK(DESPATCHING POINT)ONM25/MR93, ALONG MR93, AROUND THA         CIRCLE, PROCEED AND TURNING RIGHT INTO M27, ALONG M27 AND PROCEED INTO EKUKHANYENI,         RETURN ALONG M27, TURNING LEFT INTO MR93, ALONG MR93, INTO KWAMASHU HIGHWAY(M25),         ALONG M25, RIGHT INTO N2, ALONG THE N2, TURNING LEFT AT THE OFF-RAMP TO M21(INANDA ROAD),         LEFT INTO INANDA ROAD, INTO SEA COW LAKE ROAD, RIGHT INTO NORTH COAST ROAD, INTO         UMGENI ROAD AND CONTINUE AS PER(1.4) OR (1.5)BELOW, PICKING UP AND DROPPING OFF EN         ROUTE.				

## **CONTINUES ON PAGE 130 - PART 2**

This gazette is also available free online at www.gpwonline.co.za



KwaZulu-Natal Province KwaZulu-Natal Provinsie Isifundazwe saKwaZulu-Natali

## Provincial Gazette • Provinsiale Koerant • Igazethi Yesifundazwe


(Registered at the post office as a newspaper) • (As 'n nuusblad by die poskantoor geregistreer) (Irejistiwee njengephephandaba eposihhovisi)

## PIETERMARITZBURG

Vol. 12

25 JANUARY 2018 25 JANUARIE 2018 25 KUMASINGANA 2018 No. 1918

PART 2 OF 3



		<b>transport</b> Department: Transport <b>Province of KwaZulu-Natal</b>		<b>GAZETTE</b> LGKZNG71-2018-JAN REGION: ALL
12.9	FROM EM ALONG M RETURN HIGHWAY INANDA F	127, PASSING HLOLOHOLO A TO M27, ALONG M27, LEFT I ((M25), ALONG M25, RIGHT I ROAD, ALONG INANDA ROAE	MR25/MR93, AROUND THE CIRCLE, TUI AND PROCEED ALONG ALONG ROAD TO NTO MR93, ALONG MR93, INTO MR936, NTO THE N2, LEFT INTO INANDA ROAD D, INTO SEA COW LAKE ROAD, RIGHT IN AS PER (1.4) OR (1.5) BELOW.	O NYONI THWELENYE, AND INTO KWAMASHU (M21) OFF-RAMP, LEFT INTO
12.10	FROM TH CIRCLE, F (D138), Al	E STARTING POINT AT EMS PROCEED STRAIGHT PASSII LONG NEWLANDS EXPRESS ENI) STORE TO EMEPHENI.	CHOBENI (INANDA) / GWALA'S HOUSE THABHENI TAXI RANK ON M25/MR93, AI NG INANDA POLICE STATION, ALONG N 3 WAY, TURNING LEFT INTO DALMENY F	EWLANDS EXPRESS WAY
	ALONG D NEWLANI INTO MRS N2,LEFT I ROAD, RI OFF-RAM	ALMENNY ROAD, TURNING DS EXPRESS WAY TO GWAL 03, ALONG MR93, INTO KWA NTO M25 OFF-RAMP, (LEFT GHT INTO NORTH COAST R	LEFT INTO NEWLANDS EXPRESS WAY, LA'S HOUSE AND RETURN ALONG NEWI MASHU HIGHWAY (M25), ALONG M25, R INTO M21 (INANDA ROAD), ALONG M21 OAD, RIGHT INTO NORTH COAST ROAD MGENI ROAD) INTO UMGENI ROAD (R10 ).	LANDS EXPRESS WAY, CIGHT INTO N2, ALONG , INTO SEA COW LAKE O OR PROCEED ALONG THE
12.11	FROM TH INTO NEV CONTINU ALONG TI TURN LEF CONTINU	VLANDA EXPRESS WAY (P13 E ALONG THE ROADP138, T HE ROAD TURNING RIGHT II T NEAR THE OLD POST OF E PASSING VUSUKUKHANY O UNTIL THE T-JUNCTION W	IENI ON M25/MR93, ALONG MR93 PASS 38), ALONG P138, TURING RIGHT AFTEF URNING RIGHT AFTER PASSING EMAS NTO OLD MACHOBENI ROAD, ALONG O FICE BUILDING AND CONTINUE PASSIN A PRIMARY SCHOOL. AT THE T-JUNCTIO ITH M27 AND PROCEED TO EMTSHEBH	R PASSING EMASTEBHENI, TEBHISINI, CONTINUE LD MACHOBENI ROAD, IG ZIMELENI STORE ON WITH M27 AND
12.12	NAMIBIA FROM TH CIRCLE, F TURNING NAMIBIA, NEWLANI KWAMAS CONTINU	PROCEED STRAIGHT PASSI INTO F16 TREE ROAD, ALO CONTINUE ALONG AN UN-N DS EXPRESS WAY, ALONG N HU HIGHWAY (M25), ALONG E ALONG THE OFF-RAMP TO	IBIA (INANDA): SHEBHENI TAXI RANK ON M25/MR93, AI NG INANDA POLICE STATION, ALONG N NG F16 TREE ROAD, TURNING LEFT IN IAMED ROAD, TURN RIGHT INTO F16 TF NEWLANDS EXPRESS WAY, INTO MR93, M25, TURN RIGHT INTO N2, ALONG N2, O THE INTERSECTION WITH M19 (UMGE JMGENI ROAD AND CONTINUE AS PER	EWLANDS EXPRESS WAY, TO AN UN-NAMED ROAD TO REE ROAD, RIGHT INTO , ALONG MR93, INTO , LEFT INTO M21 OFF-RAMP, ENI ROAD), LEFT INTO M19,
12.13	M25/MR93 PASSING ALONG B BHEKUZL JUST BEF DRIVE, TU	3, ALONG THE M25, PASSING INANDA POLICE STATION-( HEKUZULU DRIVE, TURN LE JLU DRIVE OR TURNING LEF ORE ETHEMBENI BUTCHEF	INI/ NONHLANHLA'S PLACE FROM EMTS G THE TRAFFIC CIRCLE, INTO NEWLANI INTO EMASTEBHISINI OR TURN LEFT IN FT INTO A ROAD LEADING TO NAMIBIA FT INTO ITHENDE DRIVE PASSING THE I RY, ALONG THIS ROAD UNTIL THE T-JUN J DRIVE, RIGHT INTO P138 AND PROCES	DS EXPRESS WAY (P138), ITO BHEKUZULU DRIVE, AND RETURN TURNING TO FIRST LEFT, TURNING LEFT ICTION WITH BHEKUZULU
12.14	INTO KWA OFF-RAM UMHLANG	AMASHU HIGHWAY (M25), AI P TO THE M41, RIGHT INTO GA ROCKS DRIVE, LEFT INTO	KS :FROM EMTSHEBHENI TAXI RANK ON LONG THE M25, LEFT INTO THE N2, ALC THE M41, ALONG THE M41, LEFT INTO A O UMHLANGA ROCKS DRIVE, INTO LIGH AXI RANK ON TANAGER WAY.	ONG THE N2, LEFT INTO AN AN OFF-RAMP TO

		<b>transport</b> Department: Transport Province of KwaZulu-Nata	al	<b>GAZETTE</b> LGKZNG71-2018-JAN REGION: ALL
12.15	INTO MR9 ALONG TH CENTENA INTO SOL RETURN H 4.1. FROM STARTINO 4.2. FROM (N3) AND 5. FROM A INTO MR9	33, ALONG MR93, INTO KW HE N2, LEFT INTO THE N3 IRY ROAD AND PROCEED DIERS WAY AND PROCEE ROUTES: 1 CENTENARY ROAD TAXI 3 POINT ALONG THE SAM 1 SOLDIERS WAY TAXI RA RETURN TO THE STARTIN ANY OF THE ABOVE STAR 13, ALONG THE MR93, INTO	NK INTO PINE STREET AND PROCEED	TURN RIGHT INTO THE N2, OUTCH ROAD ? (LEFT INTO R (INTO ALICE STREET, RIGHT RETURN AS FOLLOWS: AY, M3 AND RETURN TO TO THE WESTERN FREEWAY I COAST ROAD:
12.16	ALONG TH INTO THE UMHLANG TAXI RAN RETURN I UMHLANG FROM AN DRIVE, RI ALTERNA INTO THE INTO MR9 ALTERNA UMHLANG KWAMASI RANK ON RESTRICT NO SETTI	HE M25, LEFT INTO THE N M41, ALONG THE M41, LE GA ROCKS DRIVE, INTO LI K IN TANAGER WAY. ROUTE: GA ROCKS TO EMTSHEBH APPROVED TAXI RANK IN GHT INTO LIGHTHOUSE F TE 1 FO THE ON-RAMP TO THE OFF-RAMP TO KWAMASH 3, AND PROCEED TO EMT TE 2 GA ROCKS DRIVE, RIGHT I HU HIGHWAY (M25), ALON M25/MR93. FION NG DOWN OF PASSENGE	N M25/MR93, ALONG MR93, INTO KWAM 2, ALONG THE N2, LEFT INTO AN OFF-R EFT INTO AN OFF-RAMP TO UMHLANGA GHTHOUSE ROAD, LEFT INTO TANAGE N TANAGER WAY, ALONG TANAGER WA COAD, INTO UMHLANGA ROCKS DRIVE, M41, ALONG THE M41, LEFT INTO THE HU HIGHWAY (M25), RIGHT INTO KWAM/ ISHEBHENI TAXI RANK ON M25/MR93. INTO BLACKBURN ROAD, RIGHT INTO N IG THE M25, INTO MR93 AND PROCEED RS ON UMHLANGA ROCKS DRIVE AND E DROPPED OFF ONLY ON FORWARD L	RAMP TO THE M41, RIGHT ROCKS DRIVE, LEFT INTO R WAY TO THE APPROVED AY, RIGHT INTO LAGOON N2, ALONG THE N2, LEFT ASHU HIGHWAY, ALONG M25, NORTH COAST ROAD, INTO D TO EMTSHEBHENI TAXI BLACKBURN ROAD ON
12.17	PUTCO D ALONG M ROAD, TU	EPORT TO DURBAN VIA N 25, TURN RIGHT INTO KW IRNING RIGHT BEFORE DI	ASHAYAZAFE: FROM EMTSHEBHENI TA AMSHAYAZAFE (OLD CASSIM STORE), EPART, PROCEED ALONG THE NARROV OCEED AS IN (1.4) OR (1.5) ABOVE.	XI RANK ON M25/MR93, PROCEED ALONG THAT
12.18	M25, PAS LEADING GROUND, THE T-JUI	SING SHEMBE MEMEORIA TO THE OLD PUTCO DEP CONTINEU PASSING KW	/SAWOTIFROM: EMTSHEBHENI TAXI RA AL/KWAMAWULA, TURN LEFT INTO A RC ORT, ALONG THIS ROAD TURNING LEF ASAWOTI, AT THE T-JUNCTION TURN R WESTHAM DRIVE, TURN RIGHT PASSI	DAD OPPOSITE THE ROAD T JUST AFTER THE SPORTS RIGHT PROCEEDING UNTIL
12.19	NGOQOK FROM TH CIRCLE, T HIGHWAY RAMP, LE WAY AND	URNING RIGHT INTO M27 (M25), TURN RIGHT INTO FT INTO M21, INTO SEA C PROCEED TO SOLDIER'S	NGOQOKAZI. ITSHEBHENI TAXI RANK ON MR25/MR93 7, ALONG M27, LEFT INTO MR93/M25, AL N2, ALONG THE N2, TURN LEFT INTO T OW LAKE ROAD, RIGHT INTO NORTH C 5 WAY TAXI RANK, OR RIGHT INTO LEOF ARY ROAD AND PROCEED TO CENTEN/	ÓNG M25, INTO KWA-MASHU HE M21 (INANDA ROAD)OFF- COAST ROAD, INTO SOLDIER'S POLD STREET, RIGHT INTO

		<b>transport</b> Department: Transport <b>Province of KwaZulu-Nata</b>	I	GAZETTE LGKZNG71-2018-JAN REGION: ALL
12.20	CONGO T FROM THI CIRCLE, T PROCEED TURN LEF (R12), INT (RIGHT IN PROCEED ALTERNA UMGENI F INTO BAY SOLDIER'S SOLDIER'S SOLDIER'S LEFT INTO TO CENTE LEFT INTO TO CENTE	URNING RIGHT INTO M27, TO CONGO AND RETURN T INTO MR93, ALONG MR9 O UMGENI ROAD, (INTO SC TO LEOPOLD STREET, RIG D TO CENTENARY ROAD TA TIVELY ROAD, (LEFT INTO ARGYLE TERRACE, RIGHT INTO QUEEI S WAY, RIGHT INTO QUEEI S WAY, TAXI RANK).SOLDIE D LEOPOLD STREET, RIGH ENARY ROAD TAXI RANK. S D LEOPOLD SREET, RIGHT ENARY ROAD TAXI RANK.	STHEBHENI TAXI RANK ON M25/MR93, AL ALONG M27, TURNING RIGHT INTO UN-N ALONG THE SAME ROUTE TURNING LEF 3, INTO KWAMASHU HIGHWAY (M25), INT DLDIER'S WAY AND PROCEED TO SOLDII GHT INTO WARWICK AVENUE, INTO CENT	AMED ROAD AND T INTO M27, ALONG M27, TO NORTH COAST ROAD ER'S WAY TAXI RANK), OR ENARY ROAD, AND ITO POINT ROAD, RIGHT ROAD, LEFT INTO ND PROCEED TO NTO RUSSEL STREET, NARY ROAD AND PROCEED ET, INTO RUSSEL STREET, ARY ROAD AND PROCEED TO WARWICK AVENUE,
12.21		NDA TO POINTS WITHIN P	ROVINCE OF KZN ONLY, OF PASSENGERS EN ROUTE	
12.22	TURNING INTO MR9 LEFT INTO	RIGHT INTO M27, AND PRO 3, ALONG MR93, INTO KWA D INANDA ROAD (M21) OFF	N MR25/MR93, ALONG MR93, AROUND TH DCEED TO AMATIKWE(SS), AND RETURN AMASHU HIGHWAY(M25), ALONG M25, RI -RAMP, LEFT INT INTO INANDA ROAD, AL NORTH COAST ROAD, INTO UMGENI ROA	ALONG M27, TURN LEFT GHT INTO N2, ALONG N2, ONG INANDA ROAD, INTO
12.23	FROM KW	AMASHU TO JOHANNESBU	JRG DIRECT RETURN	

		<b>transport</b> Department: Transport Province of KwaZulu-Natal		<b>GAZETTE</b> LGKZNG71-2018-JAN REGION: ALL
1)	Application N	Number: APP0095316	2)	Gazette Number: LGKZNG71-2018-JAN
	Applicant: T/ ID NO. 55030 Association:		4)	Applicant Address: G235 NTUZUMA T/SHIP KWA MASHU KWA-ZULU NATAL 4360
	Existing Lice ID NO. NOT A	nce Holder: NOT APPLICABLE APPLICABLE	6)	Existing Licence Holder Address: NOT APPLICABLE
7)	Type of appli	ication: NEW OPERATING LICENCE	8)	Operating Licence Number: NOTAVAILABLE
9)	Vehicle Type	: MINIBUS	10)	1 X 14 (SEATED) + 0 (STANDING)
11)	Region: GRE	ATER NORTH		
12.1	FROM DU	RBAN TO EASTLONDON DIRECT RETURN		
12.2	FROM DU	RBAN TO EAST LONDON DIRECT RETURN	I	
12.3	from inanc	la ( DURBAN) TO JOHANNESBURG		
12.4	FROM INA	ANDA ( DURBAN ) TO JOHANNESBURG		
12.5	RETURN	ROUTES: DURBAN TO INANDA (EMTSHEBI	HENI T	TAXI RANK)
	UMGENI PROCEEI		INTO I	O STREET, INTO ALBERT STREET, INTO KWAMASHU HIGHWAY (M25), INTO MR93 AND F THE STARTING POINTS MENTIONED IN THE
	OR			
	ALONG T		NG TH	REET, INTO CANNONGATE ROAD INTO THE N3, IE N2, LEFT INTO KWAMASHU HIGHWAY (M25), VERSE TO THE STARTING POINT.
12.6	FROM CE	NTENARY ROAD TAXI RANK.		
	ROAD, IN EMTSHEE	TO MARKET ROAD, LEFT INTO ALICE STRE TO NORTH COAST ROAD, INTO KWAMASH BHENI TAXI RANK AND TO ANY OF THE ST 1 IN REVERSE.	U HIG	EFT INTO ALBERT STREET INTO UMGENI HWAY (M25) INTO M93, PROCEED TO G POINTS MENTIONED ON THE FORWARD
	OR			
	ROAD, IN	TO THE N3 ALONG THE N3 (WEST BOUND) HU HIGHWAY (M25), ALONG THE M25 AND	), ÎNTC	HT INTO LEOPOLD STREET, INTO CANONGATE O THE N2 ALONG THE N2, LEFT INTO CEED A IN (1.5) ABOVE IN REVERSE TO THE
12.7	THE MR9			N:VIA NORTH COAST ROAD:INTO MR93,ALONG 5,INTO NORTH COAST ROAD, INTO UMGENI
12.8	1. MTSEB	HENI TO DURBAN VIA EKUKHANYENI.		
	FROM EN CIRCLE, F RETURN A ALONG M LEFT INT	PROCEED AND TURNING RIGHT INTO M27, ALONG M27, TURNING LEFT INTO MR93, A	, alón Long Ing Li Ad, R	EFT AT THE OFF-RAMP TO M21(INANDA ROAD), IGHT INTO NORTH COAST ROAD, INTO

		transport Department:		GAZETTE LGKZNG71-2018-JAN
		Transport Province of KwaZulu-Natal		REGION: ALL
12.9	NYONI TH	IWELENYE TO DURBAN		
	ALONG M RETURN HIGHWAY INANDA F	27, PASSING HLOLOHOLO TO M27, ALONG M27, LEFT ′(M25), ALONG M25, RIGHT ROAD, ALONG INANDA ROAI	I MR25/MR93, AROUND THE CIRCLE, TUR AND PROCEED ALONG ALONG ROAD TO INTO MR93, ALONG MR93, INTO MR936, I INTO THE N2, LEFT INTO INANDA ROAD( D, INTO SEA COW LAKE ROAD, RIGHT IN AS PER (1.4) OR (1.5) BELOW.	NYONI THWELENYE, AND NTO KWAMASHU M21) OFF-RAMP, LEFT INTO
12.10	EMSTHEE	HENI TO DURBAN VIA EMA	CHOBENI (INANDA) / GWALA'S HOUSE	
	CIRCLE, F (D138), AL	PROCEED STRAIGHT PASSI	STHABHENI TAXI RANK ON M25/MR93, AL ING INANDA POLICE STATION, ALONG NE S WAY, TURNING LEFT INTO DALMENY R	EWLANDS EXPRESS WAY
	RETURN.			
	NEWLANI INTO MR9 N2,LEFT I ROAD, RI9 OFF-RAM	DS EXPRESS WAY TO GWA 03, ALONG MR93, INTO KWA NTO M25 OFF-RAMP, (LEFT GHT INTO NORTH COAST R	LEFT INTO NEWLANDS EXPRESS WAY, LA'S HOUSE AND RETURN ALONG NEWL MASHU HIGHWAY (M25), ALONG M25, RI INTO M21 (INANDA ROAD), ALONG M21, COAD, RIGHT INTO NORTH COAST ROAD MGENI ROAD) INTO UMGENI ROAD (R102 ).	ANDS EXPRESS WAY, GHT INTO N2, ALONG INTO SEA COW LAKE OR PROCEED ALONG THE
12.11	NGONGC	WENI TO DURBAN		
	INTO NEV CONTINU ALONG TI TURN LEF CONTINU	VLANDA EXPRESS WAY (P1 E ALONG THE ROADP138, T HE ROAD TURNING RIGHT I FT NEAR THE OLD POST OF E PASSING VUSUKUKHANY O UNTIL THE T-JUNCTION W	HENI ON M25/MR93, ALONG MR93 PASSI 38), ALONG P138, TURING RIGHT AFTER IURNING RIGHT AFTER PASSING EMAST NTO OLD MACHOBENI ROAD, ALONG OL FICE BUILDING AND CONTINUE PASSING A PRIMARY SCHOOL. AT THE T-JUNCTIC ITH M27 AND PROCEED TO EMTSHEBHE	PASSING EMASTEBHENI, EBHISINI, CONTINUE D MACHOBENI ROAD, G ZIMELENI STORE DN WITH M27 AND
12.12	NAMIBIA FROM TH CIRCLE, F TURNING NAMIBIA, NEWLANI KWAMASI CONTINU	PROCEED STRAIGHT PASSI INTO F16 TREE ROAD, ALC CONTINUE ALONG AN UN-1 DS EXPRESS WAY, ALONG HU HIGHWAY (M25), ALONG E ALONG THE OFF-RAMP T	IIBIA (INANDA): SHEBHENI TAXI RANK ON M25/MR93, AL NG INANDA POLICE STATION, ALONG NE DNG F16 TREE ROAD, TURNING LEFT INT NAMED ROAD, TURN RIGHT INTO F16 TR NEWLANDS EXPRESS WAY, INTO MR93, M25, TURN RIGHT INTO N2, ALONG N2, O THE INTERSECTION WITH M19 (UMGE UMGENI ROAD AND CONTINUE AS PER (	EWLANDS EXPRESS WAY, O AN UN-NAMED ROAD TO EE ROAD, RIGHT INTO ALONG MR93, INTO LEFT INTO M21 OFF-RAMP, NI ROAD), LEFT INTO M19,
12.13	M25/MR93 PASSING ALONG BI BHEKUZU JUST BEF DRIVE, TU	3, ALONG THE M25, PASSIN INANDA POLICE STATION-( HEKUZULU DRIVE, TURN LE JLU DRIVE OR TURNING LEI ORE ETHEMBENI BUTCHEF	IINI/ NONHLANHLA'S PLACE FROM EMTS G THE TRAFFIC CIRCLE, INTO NEWLANE INTO EMASTEBHISINI OR TURN LEFT IN EFT INTO A ROAD LEADING TO NAMIBIA A FT INTO ITHENDE DRIVE PASSING THE F RY, ALONG THIS ROAD UNTIL THE T-JUN J DRIVE, RIGHT INTO P138 AND PROCEE	DS EXPRESS WAY (P138), TO BHEKUZULU DRIVE, AND RETURN TURNING TO FIRST LEFT, TURNING LEFT CTION WITH BHEKUZULU
12.14	INTO KWA OFF-RAM UMHLANO	AMASHU HIGHWAY (M25), A P TO THE M41, RIGHT INTO GA ROCKS DRIVE, LEFT INT	KS :FROM EMTSHEBHENI TAXI RANK ON LONG THE M25, LEFT INTO THE N2, ALO THE M41, ALONG THE M41, LEFT INTO A O UMHLANGA ROCKS DRIVE, INTO LIGH AXI RANK ON TANAGER WAY.	NG THE N2, LEFT INTO AN AN OFF-RAMP TO



transport Department:

Transport



**REGION: ALL** 

12.15 FROM ANY OF THE ABOVE ROUTES IN 1 TO DURBAN: VIA SPHAGHETTI JUNCTION. INTO MR93, ALONG MR93, INTO KWAMASHU HIGHWAY (M25), ALONG M25 TURN RIGHT INTO THE N2, ALONG THE N2, LEFT INTO THE N3 ON RAMP, ALONG THE N3, INTO OLD DUTCH ROAD ? (LEFT INTO CENTENARY ROAD AND PROCEED TO CENTENARY ROAD TAXI RANK) OR (INTO ALICE STREET, RIGHT INTO SOLDIERS WAY AND PROCEED TO SOLDIERS WAY TAXI RANK AND RETURN AS FOLLOWS: **RETURN ROUTES:** 4.1. FROM CENTENARY ROAD TAXI RANK RETURN TO WESTERN FREEWAY, M3 AND RETURN TO STARTING POINT ALONG THE SAME ROUTE IN REVERSE. 4.2. FROM SOLDIERS WAY TAXI RANK INTO PINE STREET AND PROCEED TO THE WESTERN FREEWAY (N3) AND RETURN TO THE STARTING POINT AS IN 4.1 5. FROM ANY OF THE ABOVE STARTING POINTS TO DURBAN : VIA NORTH COAST ROAD: INTO MR93, ALONG THE MR93, INTO KWAMASHU HIGHWAY (M25), ALONG M25, INTO NORTH COAST ROAD, INTO UMGENI ROAD AND CONTINUE AS PER(1.4) OR (1.5) ABOVE. 12.16 FROM EMTSHEBHENI TAXI RANK ON M25/MR93, ALONG MR93, INTO KWAMASHU HIGHWAY (M25), ALONG THE M25, LEFT INTO THE N2, ALONG THE N2, LEFT INTO AN OFF-RAMP TO THE M41, RIGHT INTO THE M41, ALONG THE M41, LEFT INTO AN OFF-RAMP TO UMHLANGA ROCKS DRIVE, LEFT INTO UMHLANGA ROCKS DRIVE, INTO LIGHTHOUSE ROAD, LEFT INTO TANAGER WAY TO THE APPROVED TAXI RANK IN TANAGER WAY. RETURN ROUTE: UMHLANGA ROCKS TO EMTSHEBHENI FROM AN APPROVED TAXI RANK IN TANAGER WAY, ALONG TANAGER WAY, RIGHT INTO LAGOON DRIVE, RIGHT INTO LIGHTHOUSE ROAD, INTO UMHLANGA ROCKS DRIVE, ALTERNATE 1 RIGHT INTO THE ON-RAMP TO THE M41. ALONG THE M41. LEFT INTO THE N2. ALONG THE N2. LEFT INTO THE OFF-RAMP TO KWAMASHU HIGHWAY (M25), RIGHT INTO KWAMASHU HIGHWAY, ALONG M25, INTO MR93, AND PROCEED TO EMTSHEBHENI TAXI RANK ON M25/MR93. AI TERNATE 2 UMHLANGA ROCKS DRIVE, RIGHT INTO BLACKBURN ROAD, RIGHT INTO NORTH COAST ROAD, INTO KWAMASHU HIGHWAY (M25), ALONG THE M25, INTO MR93 AND PROCEED TO EMTSHEBHENI TAXI RANK ON M25/MR93. RESTRICTION NO SETTING DOWN OF PASSENGERS ON UMHLANGA ROCKS DRIVE AND BLACKBURN ROAD ON RETURN LEG, PASSENGERS TO BE DROPPED OFF ONLY ON FORWARD LEG. PUTCO DEPORT TO DURBAN VIA MSHAYAZAFE: FROM EMTSHEBHENI TAXI RANK ON M25/MR93. 12.17 ALONG M25, TURN RIGHT INTO KWAMSHAYAZAFE (OLD CASSIM STORE), PROCEED ALONG THAT ROAD, TURNING RIGHT BEFORE DEPART, PROCEED ALONG THE NARROW ROAD AND RETURN TURNING RIGHT INTO M25 AND PROCEED AS IN (1.4) OR (1.5) ABOVE. PUTCO DEPORT/SPORTS GROUND/SAWOTIFROM: EMTSHEBHENI TAXI RANK ON M25/MR93, ALONG 12.18 M25, PASSING SHEMBE MEMEORIAL/KWAMAWULA, TURN LEFT INTO A ROAD OPPOSITE THE ROAD LEADING TO THE OLD PUTCO DEPORT, ALONG THIS ROAD TURNING LEFT JUST AFTER THE SPORTS GROUND, CONTINEU PASSING KWASAWOTI, AT THE T-JUNCTION TURN RIGHT PROCEEDING UNTIL THE T-JUNCTION WHICH BECOMES WESTHAM DRIVE, TURN RIGHT PASSING THE SPORTS GROUND, TURN LEFT INTO M25. 12.19 1.4 MTSHEBHENI TO DURBAN VIA NGOQOKAZI. NGOQOKAZI TO DURBAN. FROM THE STARTING POINT AT EMTSHEBHENI TAXI RANK ON MR25/MR93, ALONG MR93 AROUND THE CIRCLE, TURNING RIGHT INTO M27, ALONG M27, LEFT INTO MR93/M25, ALONG M25, INTO KWA-MASHU HIGHWAY(M25), TURN RIGHT INTO N2, ALONG THE N2, TURN LEFT INTO THE M21 (INANDA ROAD)OFF-RAMP, LEFT INTO M21, INTO SEA COW LAKE ROAD, RIGHT INTO NORTH COAST ROAD, INTO SOLDIER'S WAY AND PROCEED TO SOLDIER'S WAY TAXI RANK, OR RIGHT INTO LEOPOLD STREET, RIGHT INTO

WARWICK AVENUE, INTO CENTENARY ROAD AND PROCEED TO CENTENARY ROAD TAXI RANK.

		<b>transport</b> Department: Transport Province of KwaZulu-Nata	al	GAZETTE LGKZNG71-2018-JAN REGION: ALL
12.20	CONGO T FROM TH CIRCLE, 1 PROCEEL TURN LEF (R12), INT (RIGHT IN PROCEEL ALTERNA UMGENI F INTO BAY SOLDIER' SOLDIER' SOLDIER' TO CENTI LEFT INTO TO CENTI	TURNING RIGHT INTO M27 TO CONGO AND RETURN T INTO MR93, ALONG MR O UMGENI ROAD,-(INTO S ITO LEOPOLD STREET, RIG D TO CENTENARY ROAD T TIVELY ROAD,-(LEFT INTO ARGYLI TERRACE, RIGHT INTO S S WAY, RIGHT INTO QUEE S WAY TAXI RANK).SOLDII D LEOPOLD STREET, RIGH ENARY ROAD TAXI RANK. D LEOPOLD SREET, RIGHT ENARY ROAD TAXI RANK.	ISTHEBHENI TAXI RANK ON M25/MR93, A , ALONG M27, TURNING RIGHT INTO UN-I N ALONG THE SAME ROUTE TURNING LE 93, INTO KWAMASHU HIGHWAY (M25), IN OLDIER'S WAY AND PROCEED TO SOLDI GHT INTO WARWICK AVENUE, INTO CEN	NAMED ROAD AND FT INTO M27, ALONG M27, TO NORTH COAST ROAD ER'S WAY TAXI RANK), OR TENARY ROAD, AND NTO POINT ROAD, RIGHT E ROAD, LEFT INTO ND PROCEED TO INTO RUSSEL STREET, NARY ROAD AND PROCEED ET, INTO RUSSEL STREET, IARY ROAD AND PROCEED ITO WARWICK AVENUE,
12.21		ANDA TO POINTS WITHIN F NG UP OR SETTING DOWN	PROVINCE OF KZN ONLY, I OF PASSENGERS EN ROUTE	
12.22	TURNING	RIGHT INTO M27, AND PR 93, ALONG MR93, INTO KW O INANDA ROAD (M21) OFI	N MR25/MR93, ALONG MR93, AROUND TH OCEED TO AMATIKWE(SS), AND RETURN AMASHU HIGHWAY(M25), ALONG M25, RI F-RAMP, LEFT INT INTO INANDA ROAD, A NORTH COAST ROAD, INTO UMGENI RO	N ALONG M27, TURN LEFT IGHT INTO N2, ALONG N2, LONG INANDA ROAD, INTO
12.23	FROM KW	AMASHU TO JOHANNESB	URG DIRECT RETURN	

		<b>transport</b> Department: Transport Province of KwaZulu-Natal		GAZETTE LGKZNG71-2018-JAN REGION: ALL		
1)	Application	Number: APP0095318	2)	Gazette Number: LGKZNG71-2018-JAN		
3)	ID NO. 6511	AM NDIMANDE 285642088 I: INANDA TAXI OWNERS ASSOCIATION	4)	Applicant Address: 34 KARANTEEN DRIVE NEWLANDS EAST DURBAN KWA-ZULU NATAL 4001		
5)	Existing Licence Holder: NOT APPLICABLE ID NO. NOT APPLICABLE		6)	Existing Licence Holder Address: NOT APPLICABLE		
7)	Type of app	lication: NEW OPERATING LICENCE	8)	Operating Licence Number: NOTAVAILABLE		
1	Vehicle Typ Region: GR	e: MINIBUS EATER NORTH	10)	1 X 15 (SEATED) + 0 (STANDING)		
12.1	<b>`</b>	URBAN TO FASTI ONDON DIRECT RETURN				
12.2		URBAN TO EAST LONDON DIRECT RETURN				
12.2		ida ( DURBAN) TO JOHANNESBURG	•			
12.4		IANDA ( DURBAN ) TO JOHANNESBURG				
12.5		I ROUTES: DURBAN TO INANDA (EMTSHEBI				
	UMGENI PROCEE	3.1. FROM SOLDIERS WAY TAXI RANK, RIGHT INTO FIELD STREET, INTO ALBERT STREET, INTO UMGENI ROAD (R102) INTO NORTH COAST ROAD, INTO KWAMASHU HIGHWAY (M25), INTO MR93 AND PROCEED TO EMTSHEBHENI TAXI RANK AND TO ANY OF THE STARTING POINTS MENTIONED IN THE FORWARD JOURNEY.				
	OR					
12.6	ALONG <sup>-</sup> ALONG <sup>-</sup>	3.2. RIGHT INTO FIELD STREET, LEFT INTO LEOPOLD STREET, INTO CANNONGATE ROAD INTO THE N3 ALONG THE N3 (WEST BOUND ), INTO THE N2, ALONG THE N2, LEFT INTO KWAMASHU HIGHWAY (M25) ALONG THE M25AND PROCEED AS IN (1.4.) ABOVE IN REVERSE TO THE STARTING POINT. FROM CENTENARY ROAD TAXI RANK.				
	RIGHT INTO MARKET ROAD, LEFT INTO ALICE STREET, LEFT INTO ALBERT STREET INTO UMGENI ROAD, INTO NORTH COAST ROAD, INTO KWAMASHU HIGHWAY (M25) INTO M93, PROCEED TO EMTSHEBHENI TAXI RANK AND TO ANY OF THE STARTING POINTS MENTIONED ON THE FORWARD JOURNEY IN REVERSE.					
	OR					
	ROAD, I	NTO THE N3 ALONG THE N3 (WEST BOUND SHU HIGHWAY (M25), ALONG THE M25 AND	), ÎNTC	HT INTO LEOPOLD STREET, INTO CANONGATE THE N2 ALONG THE N2, LEFT INTO CEED A IN (1.5) ABOVE IN REVERSE TO THE		
12.7	THE MR			N:VIA NORTH COAST ROAD:INTO MR93,ALONG 5,INTO NORTH COAST ROAD, INTO UMGENI		
12.8	1. MTSE	1. MTSEBHENI TO DURBAN VIA EKUKHANYENI.				
	FROM E CIRCLE, RETURN ALONG I LEFT IN	I ALONG M27, TURNING LEFT INTO MR93, A	, alón Long IINg Li Dad, R	IG M27 AND PROCEED INTO EKUKHANYENI, MR93, INTO KWAMASHU HIGHWAY(M25), EFT AT THE OFF-RAMP TO M21(INANDA ROAD), IGHT INTO NORTH COAST ROAD, INTO		

		transport Department: Transport Province of KwaZulu-Natal		GAZETTE LGKZNG71-2018-JAN REGION: ALL
12.9	FROM EM ALONG M RETURN HIGHWAY INANDA F	127, PASSING HLOLOHOLO A TO M27, ALONG M27, LEFT I ((M25), ALONG M25, RIGHT I ROAD, ALONG INANDA ROAL	MR25/MR93, AROUND THE CIRCLE, TUF AND PROCEED ALONG ALONG ROAD TO NTO MR93, ALONG MR93, INTO MR936, I NTO THE N2, LEFT INTO INANDA ROAD( D, INTO SEA COW LAKE ROAD, RIGHT IN AS PER (1.4) OR (1.5) BELOW.	NYONI THWELENYE, AND NTO KWAMASHU M21) OFF-RAMP, LEFT INTO
12.10	FROM TH CIRCLE, F (D138), AI (ETHEMB	E STARTING POINT AT EMS PROCEED STRAIGHT PASSI LONG NEWLANDS EXPRESS ENI) STORE TO EMEPHENI.	CHOBENI (INANDA) / GWALA'S HOUSE THABHENI TAXI RANK ON M25/MR93, AL NG INANDA POLICE STATION, ALONG NI 3 WAY, TURNING LEFT INTO DALMENY R	EWLANDS EXPRESS WAY
	NEWLANI INTO MR9 N2,LEFT I ROAD, RI OFF-RAM	ALMENNY ROAD, TURNING DS EXPRESS WAY TO GWAL 03, ALONG MR93, INTO KWA NTO M25 OFF-RAMP, (LEFT GHT INTO NORTH COAST R	LEFT INTO NEWLANDS EXPRESS WAY, LA'S HOUSE AND RETURN ALONG NEWL MASHU HIGHWAY (M25), ALONG M25, RI INTO M21 (INANDA ROAD), ALONG M21, OAD, RIGHT INTO NORTH COAST ROAD MGENI ROAD) INTO UMGENI ROAD (R102 ).	ANDS EXPRESS WAY, GHT INTO N2, ALONG INTO SEA COW LAKE OR PROCEED ALONG THE
12.11	FROM TH INTO NEV CONTINU ALONG TI TURN LEF CONTINU	VLANDA EXPRESS WAY (P1 E ALONG THE ROADP138, T HE ROAD TURNING RIGHT II T NEAR THE OLD POST OF E PASSING VUSUKUKHANY O UNTIL THE T-JUNCTION W	IENI ON M25/MR93, ALONG MR93 PASSI 38), ALONG P138, TURING RIGHT AFTER URNING RIGHT AFTER PASSING EMAST NTO OLD MACHOBENI ROAD, ALONG OL FICE BUILDING AND CONTINUE PASSING A PRIMARY SCHOOL. AT THE T-JUNCTIO ITH M27 AND PROCEED TO EMTSHEBHE	PASSING EMASTEBHENI, EBHISINI, CONTINUE D MACHOBENI ROAD, G ZIMELENI STORE DN WITH M27 AND
12.12	NAMIBIA FROM TH CIRCLE, F TURNING NAMIBIA, NEWLANI KWAMAS CONTINU	PROCEED STRAIGHT PASSI INTO F16 TREE ROAD, ALO CONTINUE ALONG AN UN-N DS EXPRESS WAY, ALONG N HU HIGHWAY (M25), ALONG E ALONG THE OFF-RAMP TO	IBIA (INANDA): SHEBHENI TAXI RANK ON M25/MR93, AL NG INANDA POLICE STATION, ALONG NI NG F16 TREE ROAD, TURNING LEFT INT IAMED ROAD, TURN RIGHT INTO F16 TR NEWLANDS EXPRESS WAY, INTO MR93, M25, TURN RIGHT INTO N2, ALONG N2, O THE INTERSECTION WITH M19 (UMGE JMGENI ROAD AND CONTINUE AS PER (	EWLANDS EXPRESS WAY, O AN UN-NAMED ROAD TO EE ROAD, RIGHT INTO ALONG MR93, INTO LEFT INTO M21 OFF-RAMP, NI ROAD), LEFT INTO M19,
12.13	M25/MR93 PASSING ALONG B BHEKUZL JUST BEF DRIVE, TU	3, ALONG THE M25, PASSING INANDA POLICE STATION-( HEKUZULU DRIVE, TURN LE JLU DRIVE OR TURNING LEF FORE ETHEMBENI BUTCHEF	INI/ NONHLANHLA'S PLACE FROM EMTS G THE TRAFFIC CIRCLE, INTO NEWLAND INTO EMASTEBHISINI OR TURN LEFT IN EFT INTO A ROAD LEADING TO NAMIBIA A FT INTO ITHENDE DRIVE PASSING THE F RY, ALONG THIS ROAD UNTIL THE T-JUN J DRIVE, RIGHT INTO P138 AND PROCEE	DS EXPRESS WAY (P138), TO BHEKUZULU DRIVE, AND RETURN TURNING TO FIRST LEFT, TURNING LEFT CTION WITH BHEKUZULU
12.14	INTO KWA OFF-RAM UMHLANG	AMASHU HIGHWAY (M25), A P TO THE M41, RIGHT INTO GA ROCKS DRIVE, LEFT INT	KS :FROM EMTSHEBHENI TAXI RANK ON LONG THE M25, LEFT INTO THE N2, ALO THE M41, ALONG THE M41, LEFT INTO A O UMHLANGA ROCKS DRIVE, INTO LIGH XXI RANK ON TANAGER WAY.	NG THE N2, LEFT INTO AN AN OFF-RAMP TO



transport Department:

Transport



**REGION: ALL** 

12.15 FROM ANY OF THE ABOVE ROUTES IN 1 TO DURBAN: VIA SPHAGHETTI JUNCTION. INTO MR93, ALONG MR93, INTO KWAMASHU HIGHWAY (M25), ALONG M25 TURN RIGHT INTO THE N2, ALONG THE N2, LEFT INTO THE N3 ON RAMP, ALONG THE N3, INTO OLD DUTCH ROAD ? (LEFT INTO CENTENARY ROAD AND PROCEED TO CENTENARY ROAD TAXI RANK) OR (INTO ALICE STREET, RIGHT INTO SOLDIERS WAY AND PROCEED TO SOLDIERS WAY TAXI RANK AND RETURN AS FOLLOWS: **RETURN ROUTES:** 4.1. FROM CENTENARY ROAD TAXI RANK RETURN TO WESTERN FREEWAY, M3 AND RETURN TO STARTING POINT ALONG THE SAME ROUTE IN REVERSE. 4.2. FROM SOLDIERS WAY TAXI RANK INTO PINE STREET AND PROCEED TO THE WESTERN FREEWAY (N3) AND RETURN TO THE STARTING POINT AS IN 4.1 5. FROM ANY OF THE ABOVE STARTING POINTS TO DURBAN : VIA NORTH COAST ROAD: INTO MR93, ALONG THE MR93, INTO KWAMASHU HIGHWAY (M25), ALONG M25, INTO NORTH COAST ROAD, INTO UMGENI ROAD AND CONTINUE AS PER(1.4) OR (1.5) ABOVE. 12.16 FROM EMTSHEBHENI TAXI RANK ON M25/MR93, ALONG MR93, INTO KWAMASHU HIGHWAY (M25), ALONG THE M25, LEFT INTO THE N2, ALONG THE N2, LEFT INTO AN OFF-RAMP TO THE M41, RIGHT INTO THE M41, ALONG THE M41, LEFT INTO AN OFF-RAMP TO UMHLANGA ROCKS DRIVE, LEFT INTO UMHLANGA ROCKS DRIVE, INTO LIGHTHOUSE ROAD, LEFT INTO TANAGER WAY TO THE APPROVED TAXI RANK IN TANAGER WAY. RETURN ROUTE: UMHLANGA ROCKS TO EMTSHEBHENI FROM AN APPROVED TAXI RANK IN TANAGER WAY, ALONG TANAGER WAY, RIGHT INTO LAGOON DRIVE, RIGHT INTO LIGHTHOUSE ROAD, INTO UMHLANGA ROCKS DRIVE, ALTERNATE 1 RIGHT INTO THE ON-RAMP TO THE M41. ALONG THE M41. LEFT INTO THE N2. ALONG THE N2. LEFT INTO THE OFF-RAMP TO KWAMASHU HIGHWAY (M25), RIGHT INTO KWAMASHU HIGHWAY, ALONG M25, INTO MR93, AND PROCEED TO EMTSHEBHENI TAXI RANK ON M25/MR93. AI TERNATE 2 UMHLANGA ROCKS DRIVE, RIGHT INTO BLACKBURN ROAD, RIGHT INTO NORTH COAST ROAD, INTO KWAMASHU HIGHWAY (M25), ALONG THE M25, INTO MR93 AND PROCEED TO EMTSHEBHENI TAXI RANK ON M25/MR93. RESTRICTION NO SETTING DOWN OF PASSENGERS ON UMHLANGA ROCKS DRIVE AND BLACKBURN ROAD ON RETURN LEG, PASSENGERS TO BE DROPPED OFF ONLY ON FORWARD LEG. PUTCO DEPORT TO DURBAN VIA MSHAYAZAFE: FROM EMTSHEBHENI TAXI RANK ON M25/MR93. 12.17 ALONG M25, TURN RIGHT INTO KWAMSHAYAZAFE (OLD CASSIM STORE), PROCEED ALONG THAT ROAD, TURNING RIGHT BEFORE DEPART, PROCEED ALONG THE NARROW ROAD AND RETURN TURNING RIGHT INTO M25 AND PROCEED AS IN (1.4) OR (1.5) ABOVE. PUTCO DEPORT/SPORTS GROUND/SAWOTIFROM: EMTSHEBHENI TAXI RANK ON M25/MR93, ALONG 12.18 M25, PASSING SHEMBE MEMEORIAL/KWAMAWULA, TURN LEFT INTO A ROAD OPPOSITE THE ROAD LEADING TO THE OLD PUTCO DEPORT, ALONG THIS ROAD TURNING LEFT JUST AFTER THE SPORTS GROUND, CONTINEU PASSING KWASAWOTI, AT THE T-JUNCTION TURN RIGHT PROCEEDING UNTIL THE T-JUNCTION WHICH BECOMES WESTHAM DRIVE, TURN RIGHT PASSING THE SPORTS GROUND, TURN LEFT INTO M25. 12.19 1.4 MTSHEBHENI TO DURBAN VIA NGOQOKAZI. NGOQOKAZI TO DURBAN. FROM THE STARTING POINT AT EMTSHEBHENI TAXI RANK ON MR25/MR93, ALONG MR93 AROUND THE CIRCLE, TURNING RIGHT INTO M27, ALONG M27, LEFT INTO MR93/M25, ALONG M25, INTO KWA-MASHU HIGHWAY(M25), TURN RIGHT INTO N2, ALONG THE N2, TURN LEFT INTO THE M21 (INANDA ROAD)OFF-RAMP, LEFT INTO M21, INTO SEA COW LAKE ROAD, RIGHT INTO NORTH COAST ROAD, INTO SOLDIER'S WAY AND PROCEED TO SOLDIER'S WAY TAXI RANK, OR RIGHT INTO LEOPOLD STREET, RIGHT INTO

WARWICK AVENUE, INTO CENTENARY ROAD AND PROCEED TO CENTENARY ROAD TAXI RANK.

		<b>transport</b> Department: Transport <b>Province of KwaZulu-Nata</b>	I	GAZETTE LGKZNG71-2018-JAN REGION: ALL
12.20	CONGO T FROM THI CIRCLE, T PROCEED TURN LEF (R12), INT (RIGHT IN PROCEED ALTERNA UMGENI F INTO BAY SOLDIER'S SOLDIER'S SOLDIER'S LEFT INTO TO CENTE LEFT INTO TO CENTE	URNING RIGHT INTO M27, TO CONGO AND RETURN T INTO MR93, ALONG MR9 O UMGENI ROAD, (INTO SC TO LEOPOLD STREET, RIG D TO CENTENARY ROAD TA TIVELY ROAD, (LEFT INTO ARGYLE TERRACE, RIGHT INTO QUEEI S WAY, RIGHT INTO QUEEI S WAY, TAXI RANK).SOLDIE D LEOPOLD STREET, RIGH ENARY ROAD TAXI RANK. S D LEOPOLD SREET, RIGHT ENARY ROAD TAXI RANK.	STHEBHENI TAXI RANK ON M25/MR93, AL ALONG M27, TURNING RIGHT INTO UN-N ALONG THE SAME ROUTE TURNING LEF 3, INTO KWAMASHU HIGHWAY (M25), INT DLDIER'S WAY AND PROCEED TO SOLDIE GHT INTO WARWICK AVENUE, INTO CENT	AMED ROAD AND T INTO M27, ALONG M27, TO NORTH COAST ROAD ER'S WAY TAXI RANK), OR ENARY ROAD, AND ITO POINT ROAD, RIGHT ROAD, LEFT INTO ND PROCEED TO NTO RUSSEL STREET, NARY ROAD AND PROCEED ET, INTO RUSSEL STREET, ARY ROAD AND PROCEED TO WARWICK AVENUE,
12.21	FROM INANDA TO POINTS WITHIN PROVINCE OF KZN ONLY, NO PICKING UP OR SETTING DOWN OF PASSENGERS EN ROUTE			
12.22	TURNING INTO MR9 LEFT INTO	RIGHT INTO M27, AND PRO 3, ALONG MR93, INTO KWA D INANDA ROAD (M21) OFF	NMR25/MR93, ALONG MR93, AROUND TH DCEED TO AMATIKWE(SS), AND RETURN AMASHU HIGHWAY(M25), ALONG M25, RIG -RAMP, LEFT INT INTO INANDA ROAD, AL NORTH COAST ROAD, INTO UMGENI ROA	ALONG M27, TURN LEFT GHT INTO N2, ALONG N2, ONG INANDA ROAD, INTO
12.23	FROM KW	AMASHU TO JOHANNESBU	JRG DIRECT RETURN	

	transport Department: Transport Province of KwaZulu-Natal		<b>GAZETTE</b> LGKZNG71-2018-JAN REGION: ALL		
1)	Application Number: APP0095334	2)	Gazette Number: LGKZNG71-2018-JAN		
3)	Applicant: BH MNYANDU ID NO. 5108185505084 Association: INANDA TAXI OWNERS ASSOCIATION	4)	Applicant Address: 15 BEXLEY ROAD SEAVIEW KWAZULU NATAL 4094		
5)	Existing Licence Holder: NOT APPLICABLE ID NO. NOT APPLICABLE	6)	Existing Licence Holder Address: NOT APPLICABLE		
7)	Type of application: NEW OPERATING LICENCE	8)	Operating Licence Number: NOTAVAILABLE		
9)	Vehicle Type: MINIBUS	10)	1 X 15 (SEATED) + 0 (STANDING)		
11)	Region: GREATER NORTH				
12.1	FROM DURBAN TO EASTLONDON DIRECT RETUR	RN			
12.2	FROM DURBAN TO EAST LONDON DIRECT RETUR	RN			
12.3	from inanda ( DURBAN) TO JOHANNESBURG	from inanda ( DURBAN) TO JOHANNESBURG			
12.4	FROM INANDA ( DURBAN ) TO JOHANNESBURG				
12.5	RETURN ROUTES: DURBAN TO INANDA (EMTSHE	BHENI 1	AXI RANK)		
3.1. FROM SOLDIERS WAY TAXI RANK, RIGHT INTO FIELD S UMGENI ROAD (R102) INTO NORTH COAST ROAD, INTO KW PROCEED TO EMTSHEBHENI TAXI RANK AND TO ANY OF T FORWARD JOURNEY. OR 3.2. RIGHT INTO FIELD STREET, LEFT INTO LEOPOLD STREI ALONG THE N3 (WEST BOUND ), INTO THE N2, ALONG THE ALONG THE M25AND PROCEED AS IN (1.4.) ABOVE IN REVE			KWAMASHU HIGHWAY (M25), INTO MR93 AND THE STARTING POINTS MENTIONED IN THE REET, INTO CANNONGATE ROAD INTO THE N3, IE N2, LEFT INTO KWAMASHU HIGHWAY (M25),		
12.6	FROM CENTENARY ROAD TAXI RANK. RIGHT INTO MARKET ROAD, LEFT INTO ALICE STREET, LEFT INTO ALBERT STREET INTO UMGENI ROAD, INTO NORTH COAST ROAD, INTO KWAMASHU HIGHWAY (M25) INTO M93, PROCEED TO EMTSHEBHENI TAXI RANK AND TO ANY OF THE STARTING POINTS MENTIONED ON THE FORWARD JOURNEY IN REVERSE.				
	RIGHT INTO MARKET ROAD, ALONG MARKET ROAD, RIGHT INTO LEOPOLD STREET, INTO CANONGATE ROAD, INTO THE N3 ALONG THE N3 (WEST BOUND), INTO THE N2 ALONG THE N2, LEFT INTO KWAMASHU HIGHWAY (M25), ALONG THE M25 AND PROCEED A IN (1.5) ABOVE IN REVERSE TO THE STARTING.				
12.7	FROM ANY OF THE ABOVE STARTING POINTS TO DURBAN: VIA NORTH COAST ROAD: INTO MR93, ALONG THE MR93, INTO KWAMASUH HIGHWAY (M25) ALONG M25, INTO NORTH COAST ROAD, INTO UMGENI ROAD AND CONTINUE AS PER (1.4)OR(1.5).				
12.8	1. MTSEBHENI TO DURBAN VIA EKUKHANYENI. 1.1 EKUKHANYENI TO DURBAN FROM EMTSHEBHENI TAXI RANK(DESPATCHING POINT)ONM25/MR93, ALONG MR93, AROUND THA CIRCLE, PROCEED AND TURNING RIGHT INTO M27, ALONG M27 AND PROCEED INTO EKUKHANYENI, RETURN ALONG M27, TURNING LEFT INTO MR93, ALONG MR93, INTO KWAMASHU HIGHWAY(M25), ALONG M25, RIGHT INTO N2, ALONG THE N2, TURNING LEFT AT THE OFF-RAMP TO M21(INANDA ROAD), LEFT INTO INANDA ROAD, INTO SEA COW LAKE ROAD, RIGHT INTO NORTH COAST ROAD, INTO UMGENI ROAD AND CONTINUE AS PER(1.4) OR (1.5)BELOW, PICKING UP AND DROPPING OFF EN ROUTE.				

		transport Department: Transport Province of KwaZulu-Natal		<b>GAZETTE</b> LGKZNG71-2018-JAN REGION: ALL
12.9	FROM EM ALONG M RETURN HIGHWAY INANDA F	27, PASSING HLOLOHOLO A TO M27, ALONG M27, LEFT I ((M25), ALONG M25, RIGHT I ROAD, ALONG INANDA ROAE	MR25/MR93, AROUND THE CIRCLE, TUI AND PROCEED ALONG ALONG ROAD TO NTO MR93, ALONG MR93, INTO MR936, NTO THE N2, LEFT INTO INANDA ROAD D, INTO SEA COW LAKE ROAD, RIGHT IN AS PER (1.4) OR (1.5) BELOW.	O NYONI THWELENYE, AND INTO KWAMASHU (M21) OFF-RAMP, LEFT INTO
12.10	FROM TH CIRCLE, F (D138), Al	E STARTING POINT AT EMS PROCEED STRAIGHT PASSI	CHOBENI (INANDA) / GWALA'S HOUSE THABHENI TAXI RANK ON M25/MR93, AI NG INANDA POLICE STATION, ALONG N 3 WAY, TURNING LEFT INTO DALMENY F	EWLANDS EXPRESS WAY
	ALONG D NEWLANI INTO MRS N2,LEFT I ROAD, RI OFF-RAM	DS EXPRESS WAY TO GWAL 03, ALONG MR93, INTO KWA NTO M25 OFF-RAMP, (LEFT GHT INTO NORTH COAST R	LEFT INTO NEWLANDS EXPRESS WAY, LA'S HOUSE AND RETURN ALONG NEWI MASHU HIGHWAY (M25), ALONG M25, R INTO M21 (INANDA ROAD), ALONG M21 OAD, RIGHT INTO NORTH COAST ROAD MGENI ROAD) INTO UMGENI ROAD (R10 ).	LANDS EXPRESS WAY, RIGHT INTO N2, ALONG , INTO SEA COW LAKE O OR PROCEED ALONG THE
12.11	FROM TH INTO NEV CONTINU ALONG TI TURN LEF CONTINU	VLANDA EXPRESS WAY (P13 E ALONG THE ROADP138, T HE ROAD TURNING RIGHT II T NEAR THE OLD POST OF E PASSING VUSUKUKHANY O UNTIL THE T-JUNCTION W	IENI ON M25/MR93, ALONG MR93 PASS 38), ALONG P138, TURING RIGHT AFTEF URNING RIGHT AFTER PASSING EMAS NTO OLD MACHOBENI ROAD, ALONG O FICE BUILDING AND CONTINUE PASSIN A PRIMARY SCHOOL. AT THE T-JUNCTIO ITH M27 AND PROCEED TO EMTSHEBH	R PASSING EMASTEBHENI, TEBHISINI, CONTINUE LD MACHOBENI ROAD, IG ZIMELENI STORE ON WITH M27 AND
12.12	NAMIBIA FROM TH CIRCLE, F TURNING NAMIBIA, NEWLANI KWAMAS CONTINU	PROCEED STRAIGHT PASSII INTO F16 TREE ROAD, ALO CONTINUE ALONG AN UN-N DS EXPRESS WAY, ALONG N HU HIGHWAY (M25), ALONG E ALONG THE OFF-RAMP TO	IBIA (INANDA): SHEBHENI TAXI RANK ON M25/MR93, AI NG INANDA POLICE STATION, ALONG N NG F16 TREE ROAD, TURNING LEFT IN IAMED ROAD, TURN RIGHT INTO F16 TF NEWLANDS EXPRESS WAY, INTO MR93, M25, TURN RIGHT INTO N2, ALONG N2, O THE INTERSECTION WITH M19 (UMGE JMGENI ROAD AND CONTINUE AS PER	EWLANDS EXPRESS WAY, TO AN UN-NAMED ROAD TO REE ROAD, RIGHT INTO , ALONG MR93, INTO , LEFT INTO M21 OFF-RAMP, ENI ROAD), LEFT INTO M19,
12.13	M25/MR93 PASSING ALONG B BHEKUZL JUST BEF DRIVE, TU	3, ALONG THE M25, PASSING INANDA POLICE STATION-( HEKUZULU DRIVE, TURN LE JLU DRIVE OR TURNING LEF ORE ETHEMBENI BUTCHEF	INI/ NONHLANHLA'S PLACE FROM EMTS G THE TRAFFIC CIRCLE, INTO NEWLANI INTO EMASTEBHISINI OR TURN LEFT IN FT INTO A ROAD LEADING TO NAMIBIA FT INTO ITHENDE DRIVE PASSING THE I RY, ALONG THIS ROAD UNTIL THE T-JUN J DRIVE, RIGHT INTO P138 AND PROCES	DS EXPRESS WAY (P138), ITO BHEKUZULU DRIVE, AND RETURN TURNING TO FIRST LEFT, TURNING LEFT NCTION WITH BHEKUZULU
12.14	INTO KWA OFF-RAM UMHLANG	AMASHU HIGHWAY (M25), AI P TO THE M41, RIGHT INTO GA ROCKS DRIVE, LEFT INTO	KS :FROM EMTSHEBHENI TAXI RANK ON LONG THE M25, LEFT INTO THE N2, ALC THE M41, ALONG THE M41, LEFT INTO A O UMHLANGA ROCKS DRIVE, INTO LIGH XXI RANK ON TANAGER WAY.	ONG THE N2, LEFT INTO AN AN OFF-RAMP TO



transport

Transport



**REGION: ALL** Province of KwaZulu-Natal 12.15 FROM ANY OF THE ABOVE ROUTES IN 1 TO DURBAN: VIA SPHAGHETTI JUNCTION. INTO MR93, ALONG MR93, INTO KWAMASHU HIGHWAY (M25), ALONG M25 TURN RIGHT INTO THE N2, ALONG THE N2, LEFT INTO THE N3 ON RAMP, ALONG THE N3, INTO OLD DUTCH ROAD ? (LEFT INTO CENTENARY ROAD AND PROCEED TO CENTENARY ROAD TAXI RANK) OR (INTO ALICE STREET, RIGHT INTO SOLDIERS WAY AND PROCEED TO SOLDIERS WAY TAXI RANK AND RETURN AS FOLLOWS: **RETURN ROUTES:** 4.1. FROM CENTENARY ROAD TAXI RANK RETURN TO WESTERN FREEWAY, M3 AND RETURN TO STARTING POINT ALONG THE SAME ROUTE IN REVERSE. 4.2. FROM SOLDIERS WAY TAXI RANK INTO PINE STREET AND PROCEED TO THE WESTERN FREEWAY (N3) AND RETURN TO THE STARTING POINT AS IN 4.1 5. FROM ANY OF THE ABOVE STARTING POINTS TO DURBAN : VIA NORTH COAST ROAD: INTO MR93, ALONG THE MR93, INTO KWAMASHU HIGHWAY (M25), ALONG M25, INTO NORTH COAST ROAD, INTO UMGENI ROAD AND CONTINUE AS PER(1.4) OR (1.5) ABOVE. 12.16 FROM EMTSHEBHENI TAXI RANK ON M25/MR93, ALONG MR93, INTO KWAMASHU HIGHWAY (M25), ALONG THE M25, LEFT INTO THE N2, ALONG THE N2, LEFT INTO AN OFF-RAMP TO THE M41, RIGHT INTO THE M41, ALONG THE M41, LEFT INTO AN OFF-RAMP TO UMHLANGA ROCKS DRIVE, LEFT INTO UMHLANGA ROCKS DRIVE, INTO LIGHTHOUSE ROAD, LEFT INTO TANAGER WAY TO THE APPROVED TAXI RANK IN TANAGER WAY. RETURN ROUTE: UMHLANGA ROCKS TO EMTSHEBHENI FROM AN APPROVED TAXI RANK IN TANAGER WAY, ALONG TANAGER WAY, RIGHT INTO LAGOON DRIVE, RIGHT INTO LIGHTHOUSE ROAD, INTO UMHLANGA ROCKS DRIVE, ALTERNATE 1 RIGHT INTO THE ON-RAMP TO THE M41. ALONG THE M41. LEFT INTO THE N2. ALONG THE N2. LEFT INTO THE OFF-RAMP TO KWAMASHU HIGHWAY (M25), RIGHT INTO KWAMASHU HIGHWAY, ALONG M25, INTO MR93, AND PROCEED TO EMTSHEBHENI TAXI RANK ON M25/MR93. AI TERNATE 2 UMHLANGA ROCKS DRIVE, RIGHT INTO BLACKBURN ROAD, RIGHT INTO NORTH COAST ROAD, INTO KWAMASHU HIGHWAY (M25), ALONG THE M25, INTO MR93 AND PROCEED TO EMTSHEBHENI TAXI RANK ON M25/MR93. RESTRICTION NO SETTING DOWN OF PASSENGERS ON UMHLANGA ROCKS DRIVE AND BLACKBURN ROAD ON RETURN LEG, PASSENGERS TO BE DROPPED OFF ONLY ON FORWARD LEG. PUTCO DEPORT TO DURBAN VIA MSHAYAZAFE: FROM EMTSHEBHENI TAXI RANK ON M25/MR93. 12.17 ALONG M25, TURN RIGHT INTO KWAMSHAYAZAFE (OLD CASSIM STORE), PROCEED ALONG THAT ROAD, TURNING RIGHT BEFORE DEPART, PROCEED ALONG THE NARROW ROAD AND RETURN TURNING RIGHT INTO M25 AND PROCEED AS IN (1.4) OR (1.5) ABOVE. PUTCO DEPORT/SPORTS GROUND/SAWOTIFROM: EMTSHEBHENI TAXI RANK ON M25/MR93, ALONG 12.18 M25, PASSING SHEMBE MEMEORIAL/KWAMAWULA, TURN LEFT INTO A ROAD OPPOSITE THE ROAD LEADING TO THE OLD PUTCO DEPORT, ALONG THIS ROAD TURNING LEFT JUST AFTER THE SPORTS GROUND, CONTINEU PASSING KWASAWOTI, AT THE T-JUNCTION TURN RIGHT PROCEEDING UNTIL THE T-JUNCTION WHICH BECOMES WESTHAM DRIVE, TURN RIGHT PASSING THE SPORTS GROUND, TURN LEFT INTO M25. 12.19 1.4 MTSHEBHENI TO DURBAN VIA NGOQOKAZI. NGOQOKAZI TO DURBAN. FROM THE STARTING POINT AT EMTSHEBHENI TAXI RANK ON MR25/MR93, ALONG MR93 AROUND THE

CIRCLE, TURNING RIGHT INTO M27, ALONG M27, LEFT INTO MR93/M25, ALONG MR93 AROUND THE CIRCLE, TURNING RIGHT INTO M27, ALONG M27, LEFT INTO MR93/M25, ALONG M25, INTO KWA-MASHU HIGHWAY(M25), TURN RIGHT INTO N2, ALONG THE N2, TURN LEFT INTO THE M21 (INANDA ROAD)OFF-RAMP, LEFT INTO M21, INTO SEA COW LAKE ROAD, RIGHT INTO NORTH COAST ROAD, INTO SOLDIER'S WAY AND PROCEED TO SOLDIER'S WAY TAXI RANK, OR RIGHT INTO LEOPOLD STREET, RIGHT INTO WARWICK AVENUE, INTO CENTENARY ROAD AND PROCEED TO CENTENARY ROAD TAXI RANK.

		<b>transport</b> Department: Transport Province of KwaZulu-Nata	1	GAZETTE LGKZNG71-2018-JAN REGION: ALL
12.20	CONGO T FROM TH CIRCLE, T PROCEEL TURN LEI (R12), INT (RIGHT IN PROCEEL ALTERNA UMGENI I INTO BAY SOLDIER SOLDIER LEFT INTO TO CENT LEFT INTO TO CENT	TURNING RIGHT INTO M27, D TO CONGO AND RETURN FT INTO MR93, ALONG MR9 O UMGENI ROAD,-(INTO S ITO LEOPOLD STREET, RIC D TO CENTENARY ROAD T, TIVELY ROAD,-(LEFT INTO ARGYLE TERRACE, RIGHT INTO S S WAY, RIGHT INTO QUEE S WAY, RIGHT INTO QUEE O LEOPOLD STREET, RIGH ENARY ROAD TAXI RANK.	STHEBHENI TAXI RANK ON M25/MR93, J ALONG M27, TURNING RIGHT INTO UN I ALONG THE SAME ROUTE TURNING L 03, INTO KWAMASHU HIGHWAY (M25), I OLDIER'S WAY AND PROCEED TO SOLI GHT INTO WARWICK AVENUE, INTO CEI	I-NAMED ROAD AND EFT INTO M27, ALONG M27, NTO NORTH COAST ROAD DIER'S WAY TAXI RANK), OR NTENARY ROAD, AND INTO POINT ROAD, RIGHT CE ROAD, LEFT INTO AND PROCEED TO ', INTO RUSSEL STREET, 'ENARY ROAD AND PROCEED EET, INTO RUSSEL STREET, ENARY ROAD AND PROCEED INTO WARWICK AVENUE,
12.21		ANDA TO POINTS WITHIN F NG UP OR SETTING DOWN	ROVINCE OF KZN ONLY, OF PASSENGERS EN ROUTE	
12.22	TURNING	RIGHT INTO M27, AND PR 93, ALONG MR93, INTO KW 0 INANDA ROAD (M21) OFF	N MR25/MR93, ALONG MR93, AROUND T OCEED TO AMATIKWE(SS), AND RETUF AMASHU HIGHWAY(M25), ALONG M25, I F-RAMP, LEFT INT INTO INANDA ROAD, NORTH COAST ROAD, INTO UMGENI R	RN ALONG M27, TURN LEFT RIGHT INTO N2, ALONG N2, ALONG INANDA ROAD, INTO
12.23	FROM KV	VAMASHU TO JOHANNESB	URG DIRECT RETURN	

			<b>transport</b> Department: Transport Province of KwaZulu-Natal			GAZETTE LGKZNG71-2018-JAN REGION: ALL
1)	۸n		Number: APP0095351	2)	Gazette Number: LG	K7NG71_2018_ IAN
3)	Ap ID	plicant: Bl NO. 51081	H MNYANDU	4)	Applicant Address: 3075 CELE AVENUE LAMONTVILLE DURBAN KWAZULU-NATAL	
					4027	
5)			ence Holder: NOT APPLICABLE APPLICABLE	6)	Existing Licence Hol NOT APPLICABLE	der Address:
7)	Ту	pe of appli	ication: NEW OPERATING LICENCE	8)	Operating Licence N	umber: NOTAVAILABLE
9)	Ve	hicle Type	: MINIBUS TAXI	10)	1 X 9-16 (SEATED) +	0 (STANDING)
11)		-	ATER NORTH			
12.1		FROM DU	IRBAN TO EASTLONDON DIRECT RETURN			
12.2		FROM DU	IRBAN TO EAST LONDON DIRECT RETURN			
12.3		from inand	a ( DURBAN) TO JOHANNESBURG			
12.4		FROM INA	ANDA ( DURBAN ) TO JOHANNESBURG			
12.5		RETURN	ROUTES: DURBAN TO INANDA (EMTSHEBH	IENI T	AXI RANK)	
		UMGENI PROCEEL	/ SOLDIERS WAY TAXI RANK, RIGHT INTO   ROAD (R102) INTO NORTH COAST ROAD, I D TO EMTSHEBHENI TAXI RANK AND TO A D JOURNEY.	NTO ł	WAMASHU HIGHWAY	Y (M25), INTO MR93 AND
		OR				
		ALONG TH	T INTO FIELD STREET, LEFT INTO LEOPOL HE N3 (WEST BOUND ), INTO THE N2, ALON HE M25AND PROCEED AS IN (1.4.) ABOVE I	NG TH	E N2, LEFT INTO KWA	AMASHU HIGHWAY (M25),
12.6		FROM CE	NTENARY ROAD TAXI RANK.			
		ROAD, IN EMTSHEE	TO MARKET ROAD, LEFT INTO ALICE STRE TO NORTH COAST ROAD, INTO KWAMASH BHENI TAXI RANK AND TO ANY OF THE STA IN REVERSE.	U HIG	HWAY (M25) INTO M9	3, PROCEED TO
		OR				
		ROAD, IN	ITO MARKET ROAD, ALONG MARKET ROAD TO THE N3 ALONG THE N3 (WEST BOUND) HU HIGHWAY (M25), ALONG THE M25 AND G.	, INTC	THE N2 ALONG THE	N2, LEFT INTO
12.7		THE MR93	Y OF THE ABOVE STARTING POINTS TO D 3, INTO KWAMASUH HIGHWAY (M25) ALON D CONTINUE AS PER (1.4)OR(1.5).	-		

		transport Department:		GAZETTE
	ME SUIT	Transport <b>Province of KwaZulu-Natal</b>		REGION: ALL
12.8	1. MTSEB	HENI TO DURBAN VIA EKUKHANYE	NI.	
	FROM EN CIRCLE, F RETURN ALONG M LEFT INT	HANYENI TO DURBAN ITSHEBHENI TAXI RANK(DESPATC PROCEED AND TURNING RIGHT IN ALONG M27, TURNING LEFT INTO I 125, RIGHT INTO N2, ALONG THE N3 O INANDA ROAD, INTO SEA COW L ROAD AND CONTINUE AS PER(1.4)	TO M27, ALÓNG M27 AND PROCEI MR93, ALONG MR93, INTO KWAMA 2, TURNING LEFT AT THE OFF-RAI AKE ROAD, RIGHT INTO NORTH C	ED INTO EKUKHANYENI, SHU HIGHWAY(M25), MP TO M21(INANDA ROAD), OAST ROAD, INTO
12.9	NYONI TH	WELENYE TO DURBAN		
	ALONG M RETURN HIGHWAY INANDA F INTO UM(	ITSHEBHENI TAXI RANK ON MR25/ 127, PASSING HLOLOHOLO AND PR TO M27, ALONG M27, LEFT INTO M ((M25), ALONG M25, RIGHT INTO TH ROAD, ALONG INANDA ROAD, INTO GENI ROAD AND CONTINUE AS PEI	OCEÉD ALONG ALONG ROAD TO R93, ALONG MR93, INTO MR936, II HE N2, LEFT INTO INANDA ROAD(N SEA COW LAKE ROAD, RIGHT IN R (1.4) OR (1.5) BELOW.	NYONI THWELENYE, AND NTO KWAMASHU M21) OFF-RAMP, LEFT INTO
12.10	EMSTHEE	BHENI TO DURBAN VIA EMACHOBE	NI (INANDA) / GWALA'S HOUSE	
	CIRCLE, I (D138), Al	E STARTING POINT AT EMSTHABH PROCEED STRAIGHT PASSING INA LONG NEWLANDS EXPRESS WAY, ENI) STORE TO EMEPHENI.	NDA POLICE STATION, ALONG NE	WLANDS EXPRESS WAY
	RETURN.			
	NEWLANI INTO MRS N2,LEFT I ROAD, RI OFF-RAM	ALMENNY ROAD, TURNING LEFT II DS EXPRESS WAY TO GWALA'S HO 33, ALONG MR93, INTO KWAMASHL NTO M25 OFF-RAMP, (LEFT INTO N GHT INTO NORTH COAST ROAD, R P, TURN LEFT INTO M19 (UMGENI ITINUE AS PER (1.4) OR (1.5).	DUSE AND RETURN ALONG NEWL J HIGHWAY (M25), ALONG M25, RIG 121 (INANDA ROAD), ALONG M21, IGHT INTO NORTH COAST ROAD	ANDS EXPRESS WAY, GHT INTO N2, ALONG INTO SEA COW LAKE OR PROCEED ALONG THE
12.11	NGONGC	WENI TO DURBAN		
	INTO NEV CONTINU ALONG T TURN LEI CONTINU	E TAXI RANK AT EMSTHEBHENI OI VLANDA EXPRESS WAY (P138), AL E ALONG THE ROADP138, TURNIN HE ROAD TURNING RIGHT INTO OI T NEAR THE OLD POST OFFICE B E PASSING VUSUKUKHANYA PRIM D UNTIL THE T-JUNCTION WITH M2 3.	DNG P138, TURING RIGHT AFTER G RIGHT AFTER PASSING EMAST D MACHOBENI ROAD, ALONG OL UILDING AND CONTINUE PASSING ARY SCHOOL. AT THE T-JUNCTIO	PASSING EMASTEBHENI, EBHISINI, CONTINUE D MACHOBENI ROAD, S ZIMELENI STORE N WITH M27 AND
12.12	NAMIBIA FROM TH CIRCLE, F TURNING NAMIBIA, NEWLANI KWAMAS CONTINU INTO UMO	BHENI TO DURBAN VIA NAMIBIA (IN TO DURBAN E STARTING POINT AT EMTSHEBH PROCEED STRAIGHT PASSING INA INTO F16 TREE ROAD, ALONG F16 CONTINUE ALONG AN UN-NAMED DS EXPRESS WAY, ALONG NEWLA HU HIGHWAY (M25), ALONG M25, T E ALONG THE OFF-RAMP TO THE GENI ROAD (R102), ALONG UMGEN	ENI TAXI RANK ON M25/MR93, AL NDA POLICE STATION, ALONG NE TREE ROAD, TURNING LEFT INTO ROAD, TURN RIGHT INTO F16 TRI NDS EXPRESS WAY, INTO MR93, A URN RIGHT INTO N2, ALONG N2, I NTERSECTION WITH M19 (UMGEN I ROAD AND CONTINUE AS PER (1	WLANDS EXPRESS WAY, O AN UN-NAMED ROAD TO EE ROAD, RIGHT INTO ALONG MR93, INTO LEFT INTO M21 OFF-RAMP, NI ROAD), LEFT INTO M19, I.4) OR (1.5) ABOVE.
12.13	M25/MR93 PASSING ALONG B BHEKUZU JUST BEF DRIVE, TU	GLEBE/ NAMIBIA/ MASTEBHINI/ NO 3, ALONG THE M25, PASSING THE INANDA POLICE STATION-(INTO E HEKUZULU DRIVE, TURN LEFT INT JLU DRIVE OR TURNING LEFT INTC ORE ETHEMBENI BUTCHERY, ALC JRN LEFT INTO BHEKUZULU DRIVE BHENI ON M25/MR93.	TRAFFIC CIRCLE, INTO NEWLAND MASTEBHISINI OR TURN LEFT INT O A ROAD LEADING TO NAMIBIA A ITHENDE DRIVE PASSING THE F NG THIS ROAD UNTIL THE T-JUNG	S EXPRESS WAY (P138), O BHEKUZULU DRIVE, AND RETURN TURNING TO IRST LEFT, TURNING LEFT CTION WITH BHEKUZULU

	<b>P4</b>	
	transport Department:	GAZETTE LGKZNG71-2018-JAN
	Transport Province of KwaZulu-Natal	REGION: ALL
12.14	EMTSHEBHENI TO UMHLANGA ROCKS :FROM E INTO KWAMASHU HIGHWAY (M25), ALONG THE M OFF-RAMP TO THE M41, RIGHT INTO THE M41, A	A ROCKS DRIVE, INTO LIGHTHOUSE ROAD, LEFT INTO
12.15	ALONG THE N2, LEFT INTO THE N3 ON RAMP, AL CENTENARY ROAD AND PROCEED TO CENTENA INTO SOLDIERS WAY AND PROCEED TO SOLDIE RETURN ROUTES: 4.1. FROM CENTENARY ROAD TAXI RANK RETUF STARTING POINT ALONG THE SAME ROUTE IN R 4.2. FROM SOLDIERS WAY TAXI RANK INTO PINE (N3) AND RETURN TO THE STARTING POINT AS I 5. FROM ANY OF THE ABOVE STARTING POINTS INTO MR93, ALONG THE MR93, INTO KWAMASHU	HWAY (M25), ALONG M25 TURN RIGHT INTO THE N2, ONG THE N3, INTO OLD DUTCH ROAD ? (LEFT INTO RY ROAD TAXI RANK) OR (INTO ALICE STREET, RIGHT RS WAY TAXI RANK AND RETURN AS FOLLOWS: IN TO WESTERN FREEWAY, M3 AND RETURN TO EVERSE. STREET AND PROCEED TO THE WESTERN FREEWAY N 4.1 TO DURBAN : VIA NORTH COAST ROAD: HIGHWAY (M25), ALONG M25, INTO NORTH COAST
12.16	ALONG THE M25, LEFT INTO THE N2, ALONG THE	ER(1.4) OR (1.5) ABOVE. ALONG MR93, INTO KWAMASHU HIGHWAY (M25), E N2, LEFT INTO AN OFF-RAMP TO THE M41, RIGHT OFF-RAMP TO UMHLANGA ROCKS DRIVE, LEFT INTO
10.47	TAXI RANK IN TANAGER WAY. RETURN ROUTE: UMHLANGA ROCKS TO EMTSHEBHENI FROM AN APPROVED TAXI RANK IN TANAGER W DRIVE, RIGHT INTO LIGHTHOUSE ROAD, INTO UI ALTERNATE 1 RIGHT INTO THE ON-RAMP TO THE M41, ALONG INTO THE OFF-RAMP TO KWAMASHU HIGHWAY INTO MR93, AND PROCEED TO EMTSHEBHENI T/ ALTERNATE 2 UMHLANGA ROCKS DRIVE, RIGHT INTO BLACKB KWAMASHU HIGHWAY (M25), ALONG THE M25, II RANK ON M25/MR93. RESTRICTION NO SETTING DOWN OF PASSENGERS ON UMHL/ RETURN LEG, PASSENGERS TO BE DROPPED O	THE M41, LEFT INTO THE N2, ALONG THE N2, LEFT M25), RIGHT INTO KWAMASHU HIGHWAY, ALONG M25, AXI RANK ON M25/MR93. JRN ROAD, RIGHT INTO NORTH COAST ROAD, INTO ITO MR93 AND PROCEED TO EMTSHEBHENI TAXI ANGA ROCKS DRIVE AND BLACKBURN ROAD ON FF ONLY ON FORWARD LEG.
12.17		
12.18	M25, PASSING SHEMBE MEMEORIAL/KWAMAWU LEADING TO THE OLD PUTCO DEPORT, ALONG GROUND, CONTINEU PASSING KWASAWOTI, AT	M: EMTSHEBHENI TAXI RANK ON M25/MR93, ALONG LA, TURN LEFT INTO A ROAD OPPOSITE THE ROAD THIS ROAD TURNING LEFT JUST AFTER THE SPORTS THE T-JUNCTION TURN RIGHT PROCEEDING UNTIL RIVE, TURN RIGHT PASSING THE SPORTS GROUND,
12.19	CIRCLE, TURNING RIGHT INTO M27, ALONG M27, HIGHWAY(M25), TURN RIGHT INTO N2, ALONG TI RAMP, LEFT INTO M21, INTO SEA COW LAKE ROA	AXI RANK ON MR25/MR93,ALONG MR93 AROUND THE LEFT INTO MR93/M25, ALONG M25, INTO KWA-MASHU E N2, TURN LEFT INTO THE M21 (INANDA ROAD)OFF- AD, RIGHT INTO NORTH COAST ROAD, INTO SOLDIER'S NK, OR RIGHT INTO LEOPOLD STREET, RIGHT INTO D PROCEED TO CENTENARY ROAD TAXI RANK.

		<b>transport</b> Department: Transport <b>Province of KwaZulu-Nata</b>	ıl	<b>GAZETTE</b> LGKZNG71-2018-JAN REGION: ALL
12.20	CONGO T FROM TH CIRCLE, T PROCEEL TURN LEI (R12), INT (RIGHT IN PROCEEL ALTERNA UMGENI I INTO BAY SOLDIER SOLDIER LEFT INTO TO CENT LEFT INTO TO CENT	TURNING RIGHT INTO M27, D TO CONGO AND RETURN FT INTO MR93, ALONG MR9 O UMGENI ROAD,-(INTO S ITO LEOPOLD STREET, RIG D TO CENTENARY ROAD T, TIVELY ROAD,-(LEFT INTO ARGYLE TERRACE, RIGHT INTO S S WAY, RIGHT INTO QUEE S WAY TAXI RANK).SOLDIE O LEOPOLD STREET, RIGH ENARY ROAD TAXI RANK. O LEOPOLD SREET, RIGHT ENARY ROAD TAXI RANK.	STHEBHENI TAXI RANK ON M25/MR93, A , ALONG M27, TURNING RIGHT INTO UN NALONG THE SAME ROUTE TURNING LE 93, INTO KWAMASHU HIGHWAY (M25), IN OLDIER'S WAY AND PROCEED TO SOLD GHT INTO WARWICK AVENUE, INTO CEN	NAMED ROAD AND EFT INTO M27, ALONG M27, NTO NORTH COAST ROAD DIER'S WAY TAXI RANK), OR ITENARY ROAD, AND INTO POINT ROAD, RIGHT E ROAD, LEFT INTO AND PROCEED TO INTO RUSSEL STREET, ENARY ROAD AND PROCEED EET, INTO RUSSEL STREET, NARY ROAD AND PROCEED NTO WARWICK AVENUE,
12.21		ANDA TO POINTS WITHIN F NG UP OR SETTING DOWN	PROVINCE OF KZN ONLY, I OF PASSENGERS EN ROUTE	
12.22	TURNING	; RIGHT INTO M27, AND PR 93, ALONG MR93, INTO KW 0 INANDA ROAD (M21) OFF	N MR25/MR93, ALONG MR93, AROUND T OCEED TO AMATIKWE(SS), AND RETUR AMASHU HIGHWAY(M25), ALONG M25, F F-RAMP, LEFT INT INTO INANDA ROAD, A NORTH COAST ROAD, INTO UMGENI RO	N ALONG M27, TURN LEFT RIGHT INTO N2, ALONG N2, ALONG INANDA ROAD, INTO
12.23	FROM KV	VAMASHU TO JOHANNESB	URG DIRECT RETURN	

			<b>transport</b> Department: Transport Province of KwaZulu-Natal			GAZETTE LGKZNG71-2018-JAN REGION: ALL
				•		
1)	-	•		2)	Gazette Number: LG	KZNG71-2018-JAN
3)	ID	NO. 51081	H MNYANDU 85505084 INANDA TAXI OWNERS ASSOCIATION	4)	Applicant Address: 3075 CELE AVENUE LAMONTVILLE DURBAN KWAZULU-NATAL	
					4027	
5)			ence Holder: NOT APPLICABLE APPLICABLE	6)	Existing Licence Hol NOT APPLICABLE	der Address:
7)	Ту	pe of appli	ication: NEW OPERATING LICENCE	8)	Operating Licence N	umber: NOTAVAILABLE
9)			: MINIBUS TAXI	10)	1 X 9-16 (SEATED) +	0 (STANDING)
11)			ATER NORTH			
12.1		FROM DU	IRBAN TO EASTLONDON DIRECT RETURN			
12.2		FROM DU	IRBAN TO EAST LONDON DIRECT RETURN	I		
12.3		from inand	a ( DURBAN) TO JOHANNESBURG			
12.4		FROM INA	ANDA ( DURBAN ) TO JOHANNESBURG			
12.5		RETURN	ROUTES: DURBAN TO INANDA (EMTSHEBI	HENI T	AXI RANK)	
		UMGENI PROCEEL	A SOLDIERS WAY TAXI RANK, RIGHT INTO ROAD (R102) INTO NORTH COAST ROAD, D TO EMTSHEBHENI TAXI RANK AND TO A D JOURNEY.	INTO P	WAMASHU HIGHWA	Y (M25), INTO MR93 AND
		OR				
		ALONG TH	T INTO FIELD STREET, LEFT INTO LEOPOL HE N3 (WEST BOUND ), INTO THE N2, ALO HE M25AND PROCEED AS IN (1.4.) ABOVE	NG TH	E N2, LEFT INTO KWA	MASHU HIGHWAY (M25),
12.6		FROM CE	INTENARY ROAD TAXI RANK.			
		ROAD, IN EMTSHEE	TO MARKET ROAD, LEFT INTO ALICE STRE TO NORTH COAST ROAD, INTO KWAMASH BHENI TAXI RANK AND TO ANY OF THE ST / IN REVERSE.	IU HIG	HWAY (M25) INTO M9	3, PROCEED TO
		OR				
		ROAD, IN	ITO MARKET ROAD, ALONG MARKET ROAI TO THE N3 ALONG THE N3 (WEST BOUND HU HIGHWAY (M25), ALONG THE M25 AND G.	), INTC	THE N2 ALONG THE	N2, LEFT INTO
12.7		THE MR93	Y OF THE ABOVE STARTING POINTS TO D 3, INTO KWAMASUH HIGHWAY (M25) ALON D CONTINUE AS PER (1.4)OR(1.5).			

		<b>transport</b> Department: Transport		GAZETTE LGKZNG71-2018-JAN
ELISISTICS	AUE SAUE	Province of KwaZulu-Natal		REGION: ALL
12.8	1. MTSEB	HENI TO DURBAN VIA EKUKH	ANYENI.	
	FROM EM CIRCLE, F RETURN ALONG M LEFT INT	PROCEED AND TURNING RIGH ALONG M27, TURNING LEFT II 125, RIGHT INTO N2, ALONG TI O INANDA ROAD, INTO SEA CO	PATCHING POINT)ONM25/MR93, ALONG HT INTO M27, ALONG M27 AND PROCE NTO MR93, ALONG MR93, INTO KWAMA HE N2, TURNING LEFT AT THE OFF-RA OW LAKE ROAD, RIGHT INTO NORTH C R(1.4) OR (1.5)BELOW, PICKING UP ANE	ED INTO EKUKHANYENI, ASHU HIGHWAY(M25), MP TO M21(INANDA ROAD), COAST ROAD, INTO
12.9	NYONI TH	IWELENYE TO DURBAN		
	ALONG M RETURN HIGHWAY INANDA F INTO UMO	127, PASSING HLOLOHOLO AN TO M27, ALONG M27, LEFT IN ((M25), ALONG M25, RIGHT IN ROAD, ALONG INANDA ROAD, GENI ROAD AND CONTINUE A		NYONI THWELENYE, AND NTO KWAMASHU M21) OFF-RAMP, LEFT INTO
12.10	EMSTHEE	3HENI TO DURBAN VIA EMACH	HOBENI (INANDA) / GWALA'S HOUSE	
	CIRCLE, F (D138), Al	PROCEED STRAIGHT PASSING	HABHENI TAXI RANK ON M25/MR93, AL G INANDA POLICE STATION, ALONG NE VAY, TURNING LEFT INTO DALMENY R	EWLANDS EXPRESS WAY
	RETURN.			
	NEWLANI INTO MRS N2,LEFT I ROAD, RI OFF-RAM	DS EXPRESS WAY TO GWALA 03, ALONG MR93, INTO KWAM NTO M25 OFF-RAMP, (LEFT IN GHT INTO NORTH COAST RO/	EFT INTO NEWLANDS EXPRESS WAY, I 'S HOUSE AND RETURN ALONG NEWL ASHU HIGHWAY (M25), ALONG M25, RI ITO M21 (INANDA ROAD), ALONG M21, AD, RIGHT INTO NORTH COAST ROAD GENI ROAD) INTO UMGENI ROAD (R102	ANDS EXPRESS WAY, GHT INTO N2, ALONG INTO SEA COW LAKE OR PROCEED ALONG THE
12.11	NGONGC	WENI TO DURBAN		
	INTO NEV CONTINU ALONG TI TURN LEF CONTINU	VLANDA EXPRESS WAY (P138 E ALONG THE ROADP138, TU HE ROAD TURNING RIGHT IN TT NEAR THE OLD POST OFFI E PASSING VUSUKUKHANYA D UNTIL THE T-JUNCTION WIT	NI ON M25/MR93, ALONG MR93 PASSIN ), ALONG P138, TURING RIGHT AFTER RNING RIGHT AFTER PASSING EMAST TO OLD MACHOBENI ROAD, ALONG OL CE BUILDING AND CONTINUE PASSING PRIMARY SCHOOL. AT THE T-JUNCTIC H M27 AND PROCEED TO EMTSHEBHE	PASSING EMASTEBHENI, EBHISINI, CONTINUE D MACHOBENI ROAD, G ZIMELENI STORE DN WITH M27 AND
12.12	NAMIBIA FROM TH CIRCLE, F TURNING NAMIBIA, NEWLANI KWAMAS CONTINU INTO UMO	PROCEED STRAIGHT PASSING INTO F16 TREE ROAD, ALON CONTINUE ALONG AN UN-NA DS EXPRESS WAY, ALONG NE HU HIGHWAY (M25), ALONG M E ALONG THE OFF-RAMP TO GENI ROAD (R102), ALONG UM	HEBHENI TAXI RANK ON M25/MR93, AL G INANDA POLICE STATION, ALONG NE G F16 TREE ROAD, TURNING LEFT INT MED ROAD, TURN RIGHT INTO F16 TR WLANDS EXPRESS WAY, INTO MR93, 125, TURN RIGHT INTO N2, ALONG N2, THE INTERSECTION WITH M19 (UMGEI MGENI ROAD AND CONTINUE AS PER (	EWLANDS EXPRESS WAY, O AN UN-NAMED ROAD TO EE ROAD, RIGHT INTO ALONG MR93, INTO LEFT INTO M21 OFF-RAMP, NI ROAD), LEFT INTO M19, 1.4) OR (1.5) ABOVE.
12.13	M25/MR93 PASSING ALONG B BHEKUZU JUST BEF DRIVE, TU	3, ALONG THE M25, PASSING INANDA POLICE STATION-(IN HEKUZULU DRIVE, TURN LEF JLU DRIVE OR TURNING LEFT FORE ETHEMBENI BUTCHERY	I/ NONHLANHLA'S PLACE FROM EMTSI THE TRAFFIC CIRCLE, INTO NEWLAND TO EMASTEBHISINI OR TURN LEFT INT T INTO A ROAD LEADING TO NAMIBIA / INTO ITHENDE DRIVE PASSING THE F , ALONG THIS ROAD UNTIL THE T-JUN DRIVE, RIGHT INTO P138 AND PROCEE	DS EXPRESS WAY (P138), FO BHEKUZULU DRIVE, AND RETURN TURNING TO IRST LEFT, TURNING LEFT CTION WITH BHEKUZULU

	transport Department:		GAZETTE
	Transport Province of KwaZulu-Nata	ıl	REGION: ALL
12.14	INTO KWAMASHU HIGHWAY (M25), J OFF-RAMP TO THE M41, RIGHT INT	CKS :FROM EMTSHEBHENI TAXI RANK ON ALONG THE M25, LEFT INTO THE N2, ALO O THE M41, ALONG THE M41, LEFT INTO A TO UMHLANGA ROCKS DRIVE, INTO LIGH FAXI RANK ON TANAGER WAY.	NG THE N2, LEFT INTO AN AN OFF-RAMP TO
12.15	INTO MR93, ALONG MR93, INTO KW ALONG THE N2, LEFT INTO THE N3 CENTENARY ROAD AND PROCEED INTO SOLDIERS WAY AND PROCEE RETURN ROUTES: 4.1. FROM CENTENARY ROAD TAXI STARTING POINT ALONG THE SAMU 4.2. FROM SOLDIERS WAY TAXI RAI (N3) AND RETURN TO THE STARTIN 5. FROM ANY OF THE ABOVE STAR INTO MR93, ALONG THE MR93, INTO	NK INTO PINE STREET AND PROCEED TO	JRN RIGHT INTO THE N2, TCH ROAD ? (LEFT INTO NTO ALICE STREET, RIGHT TURN AS FOLLOWS: M3 AND RETURN TO THE WESTERN FREEWAY OAST ROAD:
12.16	ALONG THE M25, LEFT INTO THE M2 INTO THE M41, ALONG THE M41, LE UMHLANGA ROCKS DRIVE, INTO LIG TAXI RANK IN TANAGER WAY. RETURN ROUTE: UMHLANGA ROCKS TO EMTSHEBHI FROM AN APPROVED TAXI RANK IN DRIVE, RIGHT INTO LIGHTHOUSE R ALTERNATE 1 RIGHT INTO THE ON-RAMP TO THE INTO THE OFF-RAMP TO KWAMASH INTO MR93, AND PROCEED TO EMT ALTERNATE 2 UMHLANGA ROCKS DRIVE, RIGHT I KWAMASHU HIGHWAY (M25), ALON RANK ON M25/MR93. RESTRICTION NO SETTING DOWN OF PASSENGE!	N M25/MR93, ALONG MR93, INTO KWAMA 2, ALONG THE N2, LEFT INTO AN OFF-RAM FT INTO AN OFF-RAMP TO UMHLANGA RO 3HTHOUSE ROAD, LEFT INTO TANAGER WAY, OAD, INTO UMHLANGA ROCKS DRIVE, M41, ALONG THE M41, LEFT INTO THE N2 IU HIGHWAY (M25), RIGHT INTO KWAMAS SHEBHENI TAXI RANK ON M25/MR93. NTO BLACKBURN ROAD, RIGHT INTO NOP G THE M25, INTO MR93 AND PROCEED TO RS ON UMHLANGA ROCKS DRIVE AND BL DROPPED OFF ONLY ON FORWARD LEG	MP TO THE M41, RIGHT OCKS DRIVE, LEFT INTO WAY TO THE APPROVED RIGHT INTO LAGOON 2, ALONG THE N2, LEFT HU HIGHWAY, ALONG M25, RTH COAST ROAD, INTO D EMTSHEBHENI TAXI
12.17	PUTCO DEPORT TO DURBAN VIA M ALONG M25, TURN RIGHT INTO KW	ISHAYAZAFE: FROM EMTSHEBHENI TAXI AMSHAYAZAFE (OLD CASSIM STORE), PR EPART, PROCEED ALONG THE NARROW F	RANK ON M25/MR93, ROCEED ALONG THAT
12.18	M25, PASSING SHEMBE MEMEORIA LEADING TO THE OLD PUTCO DEPO GROUND, CONTINEU PASSING KWA	SAWOTIFROM: EMTSHEBHENI TAXI RANI L/KWAMAWULA, TURN LEFT INTO A ROAD DRT, ALONG THIS ROAD TURNING LEFT J ASAWOTI, AT THE T-JUNCTION TURN RIG WESTHAM DRIVE, TURN RIGHT PASSING	D OPPOSITE THE ROAD UST AFTER THE SPORTS HT PROCEEDING UNTIL
12.19	CIRCLE, TURNING RIGHT INTO M27 HIGHWAY(M25), TURN RIGHT INTO RAMP, LEFT INTO M21, INTO SEA C WAY AND PROCEED TO SOLDIER'S	IGOQOKAZI. TSHEBHENI TAXI RANK ON MR25/MR93,A , ALONG M27, LEFT INTO MR93/M25, ALON N2, ALONG THE N2, TURN LEFT INTO THE OW LAKE ROAD, RIGHT INTO NORTH COA WAY TAXI RANK, OR RIGHT INTO LEOPO IRY ROAD AND PROCEED TO CENTENAR	NG M25, INTO KWA-MASHU E M21 (INANDA ROAD)OFF- AST ROAD, INTO SOLDIER'S ILD STREET, RIGHT INTO

		<b>transport</b> Department: Transport Province of KwaZulu-Nata	al	GAZETTE LGKZNG71-2018-JAN REGION: ALL
12.20	CONGO T FROM TH CIRCLE, 1 PROCEEL TURN LEF (R12), INT (RIGHT IN PROCEEL ALTERNA UMGENI F INTO BAY SOLDIER' SOLDIER' SOLDIER' LEFT INTO TO CENTI LEFT INTO TO CENTI	TURNING RIGHT INTO M27 TO CONGO AND RETURI T INTO MR93, ALONG MR O UMGENI ROAD,-(INTO S ITO LEOPOLD STREET, RI D TO CENTENARY ROAD T TIVELY ROAD,-(LEFT INTO ARGYL TERRACE, RIGHT INTO S S WAY, RIGHT INTO QUEE S WAY TAXI RANK).SOLDI D LEOPOLD STREET, RIGH ENARY ROAD TAXI RANK. D LEOPOLD SREET, RIGH ENARY ROAD TAXI RANK.	ISTHEBHENI TAXI RANK ON M25/MR93, A , ALONG M27, TURNING RIGHT INTO UN- N ALONG THE SAME ROUTE TURNING LE 93, INTO KWAMASHU HIGHWAY (M25), IN SOLDIER'S WAY AND PROCEED TO SOLD GHT INTO WARWICK AVENUE, INTO CEN	NAMED ROAD AND EFT INTO M27, ALONG M27, NTO NORTH COAST ROAD DIER'S WAY TAXI RANK), OR ITENARY ROAD, AND ITENARY ROAD, AND NTO POINT ROAD, RIGHT E ROAD, LEFT INTO AND PROCEED TO INTO RUSSEL STREET, ENARY ROAD AND PROCEED EET, INTO RUSSEL STREET, NARY ROAD AND PROCEED NTO WARWICK AVENUE,
12.21		ANDA TO POINTS WITHIN I NG UP OR SETTING DOWI	PROVINCE OF KZN ONLY, N OF PASSENGERS EN ROUTE	
12.22	TURNING	RIGHT INTO M27, AND PR 93, ALONG MR93, INTO KW O INANDA ROAD (M21) OF	N MR25/MR93, ALONG MR93, AROUND T COCEED TO AMATIKWE(SS), AND RETUR /AMASHU HIGHWAY(M25), ALONG M25, R F-RAMP, LEFT INT INTO INANDA ROAD, A NORTH COAST ROAD, INTO UMGENI RC	N ALONG M27, TURN LEFT RIGHT INTO N2, ALONG N2, ALONG INANDA ROAD, INTO
12.23	FROM KW	AMASHU TO JOHANNESE	BURG DIRECT RETURN	

			<b>transport</b> Department: Transport Province of KwaZulu-Natal			GAZETTE LGKZNG71-2018-JAN REGION: ALL
1)	Ap	plication N	Number: APP0095361	2)	Gazette Number: LG	KZNG71-2018-JAN
3)	Ap ID	plicant: Bl NO. 51081	H MNYANDU	4)	Applicant Address: 3075 CELE AVENUE LAMONTVILLE, DURBAN KWAZULU-NATAL	
					4027	
5)			ence Holder: NOT APPLICABLE APPLICABLE	6)	Existing Licence Hol NOT APPLICABLE	der Address:
7)	Ту	pe of appli	ication: NEW OPERATING LICENCE	8)	Operating Licence N	umber: NOTAVAILABLE
9)			: MINIBUS TAXI	10)	1 X 9-16 (SEATED) +	0 (STANDING)
11)		-	ATER NORTH			
12.1		FROM DU	IRBAN TO EASTLONDON DIRECT RETURN			
12.2		FROM DU	IRBAN TO EAST LONDON DIRECT RETURN			
12.3		from inand	a ( DURBAN) TO JOHANNESBURG			
12.4		FROM INA	ANDA ( DURBAN ) TO JOHANNESBURG			
12.5		RETURN I	ROUTES: DURBAN TO INANDA (EMTSHEBH	IENI T	AXI RANK)	
		UMGENI PROCEEL	/ SOLDIERS WAY TAXI RANK, RIGHT INTO   ROAD (R102) INTO NORTH COAST ROAD, I D TO EMTSHEBHENI TAXI RANK AND TO A D JOURNEY.	NTO P	WAMASHU HIGHWAY	Y (M25), INTO MR93 AND
		OR				
		ALONG TH	T INTO FIELD STREET, LEFT INTO LEOPOL HE N3 (WEST BOUND ), INTO THE N2, ALON HE M25AND PROCEED AS IN (1.4.) ABOVE I	NG TH	E N2, LEFT INTO KWA	AMASHU HIGHWAY (M25),
12.6		FROM CE	INTENARY ROAD TAXI RANK.			
		ROAD, IN EMTSHEE	TO MARKET ROAD, LEFT INTO ALICE STRE TO NORTH COAST ROAD, INTO KWAMASH BHENI TAXI RANK AND TO ANY OF THE STA IN REVERSE.	U HIG	HWAY (M25) INTO M9	3, PROCEED TO
		OR				
		ROAD, IN	ITO MARKET ROAD, ALONG MARKET ROAE TO THE N3 ALONG THE N3 (WEST BOUND) HU HIGHWAY (M25), ALONG THE M25 AND G.	, INTC	THE N2 ALONG THE	N2, LEFT INTO
12.7		THE MR93	Y OF THE ABOVE STARTING POINTS TO D 3, INTO KWAMASUH HIGHWAY (M25) ALON D CONTINUE AS PER (1.4)OR(1.5).	-		

		transport Department:		GAZETTE LGKZNG71-2018-JAN
	ME SUIT	Transport <b>Province of KwaZulu-Natal</b>		REGION: ALL
12.8	1. MTSEB	HENI TO DURBAN VIA EKUKHANYE	NI.	
	FROM EN CIRCLE, F RETURN ALONG M LEFT INT	HANYENI TO DURBAN ITSHEBHENI TAXI RANK(DESPATCH PROCEED AND TURNING RIGHT INT ALONG M27, TURNING LEFT INTO M 125, RIGHT INTO N2, ALONG THE N2 O INANDA ROAD, INTO SEA COW L/ ROAD AND CONTINUE AS PER(1.4)	O M27, ALÓNG M27 AND PROCE IR93, ALONG MR93, INTO KWAMA , TURNING LEFT AT THE OFF-RAI AKE ROAD, RIGHT INTO NORTH C	ED INTO EKUKHANYENI, SHU HIGHWAY(M25), MP TO M21(INANDA ROAD), OAST ROAD, INTO
12.9	NYONI TH	WELENYE TO DURBAN		
	ALONG M RETURN HIGHWAY INANDA F INTO UM(	ITSHEBHENI TAXI RANK ON MR25/N 127, PASSING HLOLOHOLO AND PR TO M27, ALONG M27, LEFT INTO MF ((M25), ALONG M25, RIGHT INTO TH ROAD, ALONG INANDA ROAD, INTO GENI ROAD AND CONTINUE AS PEF	OCEED ALONG ALONG ROAD TO R93, ALONG MR93, INTO MR936, II IE N2, LEFT INTO INANDA ROAD(N SEA COW LAKE ROAD, RIGHT INT R (1.4) OR (1.5) BELOW.	NYONI THWELENYE, AND NTO KWAMASHU //21) OFF-RAMP, LEFT INTO
12.10	EMSTHEE	3HENI TO DURBAN VIA EMACHOBE	NI (INANDA) / GWALA'S HOUSE	
	CIRCLE, I (D138), Al	E STARTING POINT AT EMSTHABH PROCEED STRAIGHT PASSING INAI LONG NEWLANDS EXPRESS WAY, <sup>-</sup> ENI) STORE TO EMEPHENI.	NDA POLICE STATION, ALONG NE	WLANDS EXPRESS WAY
	RETURN.			
	NEWLANI INTO MRS N2,LEFT I ROAD, RI OFF-RAM	ALMENNY ROAD, TURNING LEFT IN DS EXPRESS WAY TO GWALA'S HO 93, ALONG MR93, INTO KWAMASHU NTO M25 OFF-RAMP, (LEFT INTO M GHT INTO NORTH COAST ROAD, RI P, TURN LEFT INTO M19 (UMGENI F ITINUE AS PER (1.4) OR (1.5).	USE AND RETURN ALONG NEWL/ HIGHWAY (M25), ALONG M25, RIC 21 (INANDA ROAD), ALONG M21, GHT INTO NORTH COAST ROAD	ANDS EXPRESS WAY, GHT INTO N2, ALONG INTO SEA COW LAKE OR PROCEED ALONG THE
12.11	NGONGC	WENI TO DURBAN		
	INTO NEV CONTINU ALONG T TURN LEI CONTINU	E TAXI RANK AT EMSTHEBHENI ON VLANDA EXPRESS WAY (P138), ALC E ALONG THE ROADP138, TURNING HE ROAD TURNING RIGHT INTO OL T NEAR THE OLD POST OFFICE BU E PASSING VUSUKUKHANYA PRIM D UNTIL THE T-JUNCTION WITH M2 3.	DNG P138, TURING RIGHT AFTER G RIGHT AFTER PASSING EMAST D MACHOBENI ROAD, ALONG OL JILDING AND CONTINUE PASSING ARY SCHOOL. AT THE T-JUNCTIO	PASSING EMASTEBHENI, EBHISINI, CONTINUE D MACHOBENI ROAD, S ZIMELENI STORE N WITH M27 AND
12.12	NAMIBIA FROM TH CIRCLE, F TURNING NAMIBIA, NEWLANI KWAMAS CONTINU	3HENI TO DURBAN VIA NAMIBIA (IN TO DURBAN E STARTING POINT AT EMTSHEBH PROCEED STRAIGHT PASSING INAI INTO F16 TREE ROAD, ALONG F16 CONTINUE ALONG AN UN-NAMED DS EXPRESS WAY, ALONG NEWLAI HU HIGHWAY (M25), ALONG M25, T E ALONG THE OFF-RAMP TO THE I GENI ROAD (R102), ALONG UMGEN	ENI TAXI RANK ON M25/MR93, AL NDA POLICE STATION, ALONG NE TREE ROAD, TURNING LEFT INT ROAD, TURN RIGHT INTO F16 TRE NDS EXPRESS WAY, INTO MR93, / URN RIGHT INTO N2, ALONG N2, I NTERSECTION WITH M19 (UMGEN	WLANDS EXPRESS WAY, O AN UN-NAMED ROAD TO EE ROAD, RIGHT INTO ALONG MR93, INTO LEFT INTO M21 OFF-RAMP, NI ROAD), LEFT INTO M19,
12.13	M25/MR93 PASSING ALONG B BHEKUZU JUST BEF DRIVE, TU	GLEBE/ NAMIBIA/ MASTEBHINI/ NON 3, ALONG THE M25, PASSING THE 1 INANDA POLICE STATION-(INTO EN HEKUZULU DRIVE, TURN LEFT INTO JLU DRIVE OR TURNING LEFT INTO ORE ETHEMBENI BUTCHERY, ALO JRN LEFT INTO BHEKUZULU DRIVE BHENI ON M25/MR93.	RAFFIC CIRCLE, INTO NEWLAND MASTEBHISINI OR TURN LEFT INT D A ROAD LEADING TO NAMIBIA A ITHENDE DRIVE PASSING THE FI NG THIS ROAD UNTIL THE T-JUNG	S EXPRESS WAY (P138), O BHEKUZULU DRIVE, ND RETURN TURNING TO IRST LEFT, TURNING LEFT CTION WITH BHEKUZULU

	transport	GAZETTE
02	Department:	LGKZNG71-2018-JAN
	Transport Province of KwaZulu-Natal	REGION: ALL
12.14	INTO KWAMASHU HIGHWAY (M25), AL OFF-RAMP TO THE M41, RIGHT INTO	S :FROM EMTSHEBHENI TAXI RANK ON M25/MR93, ALONG MR93, ONG THE M25, LEFT INTO THE N2, ALONG THE N2, LEFT INTO AN 'HE M41, ALONG THE M41, LEFT INTO AN OFF-RAMP TO UMHLANGA ROCKS DRIVE, INTO LIGHTHOUSE ROAD, LEFT INTO KI RANK ON TANAGER WAY.
12.15	INTO MR93, ALONG MR93, INTO KWAM ALONG THE N2, LEFT INTO THE N3 ON CENTENARY ROAD AND PROCEED TO INTO SOLDIERS WAY AND PROCEED RETURN ROUTES: 4.1. FROM CENTENARY ROAD TAXI RA STARTING POINT ALONG THE SAME F 4.2. FROM SOLDIERS WAY TAXI RANK (N3) AND RETURN TO THE STARTING 5. FROM ANY OF THE ABOVE STARTING	INTO PINE STREET AND PROCEED TO THE WESTERN FREEWAY POINT AS IN 4.1 IG POINTS TO DURBAN : VIA NORTH COAST ROAD:
	ROAD, INTO UMGENI ROAD AND CON	WAMASHU HIGHWAY (M25), ALONG M25, INTO NORTH COAST TINUE AS PER(1.4) OR (1.5) ABOVE.
12.16	ALONG THE M25, LEFT INTO THE N2, A INTO THE M41, ALONG THE M41, LEFT UMHLANGA ROCKS DRIVE, INTO LIGH TAXI RANK IN TANAGER WAY. RETURN ROUTE: UMHLANGA ROCKS TO EMTSHEBHEN FROM AN APPROVED TAXI RANK IN TA DRIVE, RIGHT INTO LIGHTHOUSE ROA ALTERNATE 1 RIGHT INTO THE ON-RAMP TO THE MA INTO THE OFF-RAMP TO KWAMASHU INTO MR93, AND PROCEED TO EMTSH ALTERNATE 2 UMHLANGA ROCKS DRIVE, RIGHT INT KWAMASHU HIGHWAY (M25), ALONG RANK ON M25/MR93. RESTRICTION NO SETTING DOWN OF PASSENGERS RETURN LEG, PASSENGERS TO BE D	ANAGER WAY, ALONG TANAGER WAY, RIGHT INTO LAGOON AD, INTO UMHLANGA ROCKS DRIVE, 41, ALONG THE M41, LEFT INTO THE N2, ALONG THE N2, LEFT HIGHWAY (M25), RIGHT INTO KWAMASHU HIGHWAY, ALONG M25, HEBHENI TAXI RANK ON M25/MR93. O BLACKBURN ROAD, RIGHT INTO NORTH COAST ROAD, INTO THE M25, INTO MR93 AND PROCEED TO EMTSHEBHENI TAXI ON UMHLANGA ROCKS DRIVE AND BLACKBURN ROAD ON ROPPED OFF ONLY ON FORWARD LEG.
12.17	ALONG M25, TURN RIGHT INTO KWAM	HAYAZAFE: FROM EMTSHEBHENI TAXI RANK ON M25/MR93, SHAYAZAFE (OLD CASSIM STORE), PROCEED ALONG THAT ART, PROCEED ALONG THE NARROW ROAD AND RETURN EED AS IN (1.4) OR (1.5) ABOVE.
12.18	M25, PASSING SHEMBE MEMEORIAL/ LEADING TO THE OLD PUTCO DEPOR GROUND, CONTINEU PASSING KWAS	WOTIFROM: EMTSHEBHENI TAXI RANK ON M25/MR93, ALONG WAMAWULA, TURN LEFT INTO A ROAD OPPOSITE THE ROAD T, ALONG THIS ROAD TURNING LEFT JUST AFTER THE SPORTS AWOTI, AT THE T-JUNCTION TURN RIGHT PROCEEDING UNTIL ESTHAM DRIVE, TURN RIGHT PASSING THE SPORTS GROUND,
12.19	CIRCLE, TURNING RIGHT INTO M27, A HIGHWAY(M25), TURN RIGHT INTO N2 RAMP, LEFT INTO M21, INTO SEA COV WAY AND PROCEED TO SOLDIER'S W	DQOKAZI. HEBHENI TAXI RANK ON MR25/MR93,ALONG MR93 AROUND THE LONG M27, LEFT INTO MR93/M25, ALONG M25, INTO KWA-MASHU , ALONG THE N2, TURN LEFT INTO THE M21 (INANDA ROAD)OFF- / LAKE ROAD, RIGHT INTO NORTH COAST ROAD, INTO SOLDIER'S AY TAXI RANK, OR RIGHT INTO LEOPOLD STREET, RIGHT INTO / ROAD AND PROCEED TO CENTENARY ROAD TAXI RANK.

		<b>transport</b> Department: Transport Province of KwaZulu-Nata	1	GAZETTE LGKZNG71-2018-JAN REGION: ALL
12.20	CONGO T FROM TH CIRCLE, 1 PROCEEL TURN LEF (R12), INT (RIGHT IN PROCEEL ALTERNA UMGENI F INTO BAY SOLDIER' SOLDIER' SOLDIER' LEFT INTO TO CENTI LEFT INTO TO CENTI	TURNING RIGHT INTO M27 TO CONGO AND RETURN T INTO MR93, ALONG MR O UMGENI ROAD,-(INTO S ITO LEOPOLD STREET, RIG D TO CENTENARY ROAD T TIVELY ROAD,-(LEFT INTO ARGYLI Y TERRACE, RIGHT INTO S S WAY, RIGHT INTO QUEE S WAY TAXI RANK).SOLDI D LEOPOLD STREET, RIGH ENARY ROAD TAXI RANK. D LEOPOLD SREET, RIGH ENARY ROAD TAXI RANK.	STHEBHENI TAXI RANK ON M25/MR93, A , ALONG M27, TURNING RIGHT INTO UN-I NALONG THE SAME ROUTE TURNING LE 93, INTO KWAMASHU HIGHWAY (M25), IN OLDIER'S WAY AND PROCEED TO SOLDI GHT INTO WARWICK AVENUE, INTO CEN	NAMED ROAD AND FT INTO M27, ALONG M27, TO NORTH COAST ROAD IER'S WAY TAXI RANK), OR TENARY ROAD, AND NTO POINT ROAD, RIGHT E ROAD, LEFT INTO ND PROCEED TO INTO RUSSEL STREET, NARY ROAD AND PROCEED ET, INTO RUSSEL STREET, IARY ROAD AND PROCEED ITO WARWICK AVENUE,
12.21		ANDA TO POINTS WITHIN F NG UP OR SETTING DOWN	PROVINCE OF KZN ONLY, I OF PASSENGERS EN ROUTE	
12.22	TURNING	RIGHT INTO M27, AND PR 93, ALONG MR93, INTO KW O INANDA ROAD (M21) OFI	N MR25/MR93, ALONG MR93, AROUND TH OCEED TO AMATIKWE(SS), AND RETURN AMASHU HIGHWAY(M25), ALONG M25, R F-RAMP, LEFT INT INTO INANDA ROAD, A NORTH COAST ROAD, INTO UMGENI RO	N ALONG M27, TURN LEFT IGHT INTO N2, ALONG N2, LONG INANDA ROAD, INTO
12.23	FROM KW	AMASHU TO JOHANNESB	URG DIRECT RETURN	

	<b>transport</b> Department:         Transport         Province of KwaZulu-Natal		LGKZ	ZETTE NG71-2018-JAN DN: ALL	
1)	Application Number: APP0095377	2)	Gazette Number: LGKZNG7	1-2018-JAN	
	Applicant: BA MNGOMA ID NO. 4712255270080 Association: INANDA TAXI OWNERS ASSOCIATION	4)	Applicant Address: 216 GWALA STREET LAMONTVILLE 4027		
	Existing Licence Holder: NOT APPLICABLE ID NO. NOT APPLICABLE	6)	Existing Licence Holder Ad NOT APPLICABLE	dress:	
7)	Type of application: NEW OPERATING LICENCE	8)	Operating Licence Number	NOTAVAILABLE	
9)	Vehicle Type: MINIBUS	10)	1 X 0 (SEATED) + 16 (STAN	DING)	
11)	Region: GREATER NORTH	-			
12.1	FROM DURBAN TO EASTLONDON DIRECT RETUR	RN			
12.2	FROM DURBAN TO EAST LONDON DIRECT RETU	RN			
12.3	3 from inanda ( DURBAN) TO JOHANNESBURG				
12.4	FROM INANDA ( DURBAN ) TO JOHANNESBURG				
12.5	RETURN ROUTES: DURBAN TO INANDA (EMTSHE	EBHENI T	AXI RANK)		
	3.1. FROM SOLDIERS WAY TAXI RANK, RIGHT INTO FIELD STREET, INTO ALBERT STREET, INTO UMGENI ROAD (R102) INTO NORTH COAST ROAD, INTO KWAMASHU HIGHWAY (M25), INTO MR93 AND PROCEED TO EMTSHEBHENI TAXI RANK AND TO ANY OF THE STARTING POINTS MENTIONED IN THE FORWARD JOURNEY. OR 3.2. RIGHT INTO FIELD STREET, LEFT INTO LEOPOLD STREET, INTO CANNONGATE ROAD INTO THE N3, ALONG THE N3 (WEST BOUND ), INTO THE N2, ALONG THE N2, LEFT INTO KWAMASHU HIGHWAY (M25),				
12.6	ALONG THE M25AND PROCEED AS IN (1.4.) ABOV FROM CENTENARY ROAD TAXI RANK.				
	RIGHT INTO MARKET ROAD, LEFT INTO ALICE ST ROAD, INTO NORTH COAST ROAD, INTO KWAMA EMTSHEBHENI TAXI RANK AND TO ANY OF THE S JOURNEY IN REVERSE.	SHU HIG	HWAY (M25) INTO M93, PRO	CEED TO	
	OR				
	RIGHT INTO MARKET ROAD, ALONG MARKET ROAD, RIGHT INTO LEOPOLD STREET, INTO CANONGATE ROAD, INTO THE N3 ALONG THE N3 (WEST BOUND), INTO THE N2 ALONG THE N2, LEFT INTO KWAMASHU HIGHWAY (M25), ALONG THE M25 AND PROCEED A IN (1.5) ABOVE IN REVERSE TO THE STARTING.				
12.7	FROM ANY OF THE ABOVE STARTING POINTS TO THE MR93, INTO KWAMASUH HIGHWAY (M25) AL ROAD AND CONTINUE AS PER (1.4)OR(1.5).				
12.8	1. MTSEBHENI TO DURBAN VIA EKUKHANYENI.				
	1.1 EKUKHANYENI TO DURBAN FROM EMTSHEBHENI TAXI RANK(DESPATCHING CIRCLE, PROCEED AND TURNING RIGHT INTO M RETURN ALONG M27, TURNING LEFT INTO MR93 ALONG M25, RIGHT INTO N2, ALONG THE N2, TUF LEFT INTO INANDA ROAD, INTO SEA COW LAKE F UMGENI ROAD AND CONTINUE AS PER(1.4) OR ( ROUTE.	27, ALÓN , ALONG RNING LI ROAD, R	IG M27 AND PROCEED INTO MR93, INTO KWAMASHU HIG EFT AT THE OFF-RAMP TO M IGHT INTO NORTH COAST R	EKUKHANYENI, GHWAY(M25), 121(INANDA ROAD), OAD, INTO	

		transport Department:		GAZETTE
	AND NOT	Transport Province of KwaZulu-Natal		REGION: ALL
12.9	NYONI TH	IWELENYE TO DURBAN		
	ALONG M RETURN HIGHWAY INANDA F	127, PASSING HLOLOHOLO A TO M27, ALONG M27, LEFT 1 ((M25), ALONG M25, RIGHT 1 ROAD, ALONG INANDA ROAI	I MR25/MR93, AROUND THE CIRCLE, TUR AND PROCEED ALONG ALONG ROAD TO INTO MR93, ALONG MR93, INTO MR936, I INTO THE N2, LEFT INTO INANDA ROAD(I D, INTO SEA COW LAKE ROAD, RIGHT IN AS PER (1.4) OR (1.5) BELOW.	NYONI THWELENYE, AND NTO KWAMASHU M21) OFF-RAMP, LEFT INTO
12.10	EMSTHEE	3HENI TO DURBAN VIA EMA	CHOBENI (INANDA) / GWALA'S HOUSE	
	CIRCLE, F (D138), AL	PROCEED STRAIGHT PASSI	STHABHENI TAXI RANK ON M25/MR93, AL NG INANDA POLICE STATION, ALONG NE S WAY, TURNING LEFT INTO DALMENY R	EWLANDS EXPRESS WAY
	RETURN.			
	NEWLANI INTO MRS N2,LEFT I ROAD, RI OFF-RAM	DS EXPRESS WAY TO GWAI 03, ALONG MR93, INTO KWA NTO M25 OFF-RAMP, (LEFT GHT INTO NORTH COAST R	LEFT INTO NEWLANDS EXPRESS WAY, I LA'S HOUSE AND RETURN ALONG NEWL MASHU HIGHWAY (M25), ALONG M25, RI INTO M21 (INANDA ROAD), ALONG M21, OAD, RIGHT INTO NORTH COAST ROAD MGENI ROAD) INTO UMGENI ROAD (R102 ).	ANDS EXPRESS WAY, GHT INTO N2, ALONG INTO SEA COW LAKE OR PROCEED ALONG THE
12.11	NGONGC	WENI TO DURBAN		
	INTO NEV CONTINU ALONG TI TURN LEF CONTINU	VLANDA EXPRESS WAY (P1 E ALONG THE ROADP138, T HE ROAD TURNING RIGHT I FT NEAR THE OLD POST OF E PASSING VUSUKUKHANY O UNTIL THE T-JUNCTION W	HENI ON M25/MR93, ALONG MR93 PASSII 38), ALONG P138, TURING RIGHT AFTER FURNING RIGHT AFTER PASSING EMAST NTO OLD MACHOBENI ROAD, ALONG OL FICE BUILDING AND CONTINUE PASSING (A PRIMARY SCHOOL. AT THE T-JUNCTIC (ITH M27 AND PROCEED TO EMTSHEBHE	PASSING EMASTEBHENI, EBHISINI, CONTINUE D MACHOBENI ROAD, G ZIMELENI STORE DN WITH M27 AND
12.12	NAMIBIA FROM TH CIRCLE, F TURNING NAMIBIA, NEWLANI KWAMASI CONTINU	PROCEED STRAIGHT PASSI INTO F16 TREE ROAD, ALO CONTINUE ALONG AN UN-N DS EXPRESS WAY, ALONG I HU HIGHWAY (M25), ALONG E ALONG THE OFF-RAMP T	IIBIA (INANDA): SHEBHENI TAXI RANK ON M25/MR93, AL NG INANDA POLICE STATION, ALONG NE DNG F16 TREE ROAD, TURNING LEFT INT VAMED ROAD, TURN RIGHT INTO F16 TR NEWLANDS EXPRESS WAY, INTO MR93, B M25, TURN RIGHT INTO N2, ALONG N2, O THE INTERSECTION WITH M19 (UMGE) UMGENI ROAD AND CONTINUE AS PER (	EWLANDS EXPRESS WAY, O AN UN-NAMED ROAD TO EE ROAD, RIGHT INTO ALONG MR93, INTO LEFT INTO M21 OFF-RAMP, NI ROAD), LEFT INTO M19,
12.13	M25/MR93 PASSING ALONG BI BHEKUZU JUST BEF DRIVE, TU	3, ALONG THE M25, PASSIN INANDA POLICE STATION-( HEKUZULU DRIVE, TURN LE JLU DRIVE OR TURNING LEF ORE ETHEMBENI BUTCHEF	INI/ NONHLANHLA'S PLACE FROM EMTS G THE TRAFFIC CIRCLE, INTO NEWLAND INTO EMASTEBHISINI OR TURN LEFT INT EFT INTO A ROAD LEADING TO NAMIBIA / FT INTO ITHENDE DRIVE PASSING THE F RY, ALONG THIS ROAD UNTIL THE T-JUN J DRIVE, RIGHT INTO P138 AND PROCEE	DS EXPRESS WAY (P138), TO BHEKUZULU DRIVE, AND RETURN TURNING TO IRST LEFT, TURNING LEFT CTION WITH BHEKUZULU
12.14	INTO KWA OFF-RAM UMHLANO	AMASHU HIGHWAY (M25), A P TO THE M41, RIGHT INTO GA ROCKS DRIVE, LEFT INT	KS :FROM EMTSHEBHENI TAXI RANK ON LONG THE M25, LEFT INTO THE N2, ALO THE M41, ALONG THE M41, LEFT INTO A O UMHLANGA ROCKS DRIVE, INTO LIGH AXI RANK ON TANAGER WAY.	NG THE N2, LEFT INTO AN



transport

Transport



REGION: ALL

Province of KwaZulu-Natal 12.15 FROM ANY OF THE ABOVE ROUTES IN 1 TO DURBAN: VIA SPHAGHETTI JUNCTION. INTO MR93, ALONG MR93, INTO KWAMASHU HIGHWAY (M25), ALONG M25 TURN RIGHT INTO THE N2, ALONG THE N2, LEFT INTO THE N3 ON RAMP, ALONG THE N3, INTO OLD DUTCH ROAD ? (LEFT INTO CENTENARY ROAD AND PROCEED TO CENTENARY ROAD TAXI RANK) OR (INTO ALICE STREET, RIGHT INTO SOLDIERS WAY AND PROCEED TO SOLDIERS WAY TAXI RANK AND RETURN AS FOLLOWS: RETURN ROUTES: 4.1. FROM CENTENARY ROAD TAXI RANK RETURN TO WESTERN FREEWAY, M3 AND RETURN TO STARTING POINT ALONG THE SAME ROUTE IN REVERSE. 4.2. FROM SOLDIERS WAY TAXI RANK INTO PINE STREET AND PROCEED TO THE WESTERN FREEWAY (N3) AND RETURN TO THE STARTING POINT AS IN 4.1 5. FROM ANY OF THE ABOVE STARTING POINTS TO DURBAN : VIA NORTH COAST ROAD: INTO MR93, ALONG THE MR93, INTO KWAMASHU HIGHWAY (M25), ALONG M25, INTO NORTH COAST ROAD, INTO UMGENI ROAD AND CONTINUE AS PER(1.4) OR (1.5) ABOVE. 12.16 FROM EMTSHEBHENI TAXI RANK ON M25/MR93, ALONG MR93, INTO KWAMASHU HIGHWAY (M25), ALONG THE M25, LEFT INTO THE N2, ALONG THE N2, LEFT INTO AN OFF-RAMP TO THE M41, RIGHT INTO THE M41, ALONG THE M41, LEFT INTO AN OFF-RAMP TO UMHLANGA ROCKS DRIVE, LEFT INTO UMHLANGA ROCKS DRIVE, INTO LIGHTHOUSE ROAD, LEFT INTO TANAGER WAY TO THE APPROVED TAXI RANK IN TANAGER WAY. RETURN ROUTE: UMHLANGA ROCKS TO EMTSHEBHENI FROM AN APPROVED TAXI RANK IN TANAGER WAY, ALONG TANAGER WAY, RIGHT INTO LAGOON DRIVE, RIGHT INTO LIGHTHOUSE ROAD, INTO UMHLANGA ROCKS DRIVE, ALTERNATE 1 RIGHT INTO THE ON-RAMP TO THE M41. ALONG THE M41. LEFT INTO THE N2. ALONG THE N2. LEFT INTO THE OFF-RAMP TO KWAMASHU HIGHWAY (M25), RIGHT INTO KWAMASHU HIGHWAY, ALONG M25, INTO MR93, AND PROCEED TO EMTSHEBHENI TAXI RANK ON M25/MR93. AI TERNATE 2 UMHLANGA ROCKS DRIVE, RIGHT INTO BLACKBURN ROAD, RIGHT INTO NORTH COAST ROAD, INTO KWAMASHU HIGHWAY (M25), ALONG THE M25, INTO MR93 AND PROCEED TO EMTSHEBHENI TAXI RANK ON M25/MR93. RESTRICTION NO SETTING DOWN OF PASSENGERS ON UMHLANGA ROCKS DRIVE AND BLACKBURN ROAD ON RETURN LEG, PASSENGERS TO BE DROPPED OFF ONLY ON FORWARD LEG. PUTCO DEPORT TO DURBAN VIA MSHAYAZAFE: FROM EMTSHEBHENI TAXI RANK ON M25/MR93. 12.17 ALONG M25, TURN RIGHT INTO KWAMSHAYAZAFE (OLD CASSIM STORE), PROCEED ALONG THAT ROAD, TURNING RIGHT BEFORE DEPART, PROCEED ALONG THE NARROW ROAD AND RETURN TURNING RIGHT INTO M25 AND PROCEED AS IN (1.4) OR (1.5) ABOVE. 12.18 PUTCO DEPORT/SPORTS GROUND/SAWOTIFROM: EMTSHEBHENI TAXI RANK ON M25/MR93, ALONG M25, PASSING SHEMBE MEMEORIAL/KWAMAWULA, TURN LEFT INTO A ROAD OPPOSITE THE ROAD LEADING TO THE OLD PUTCO DEPORT, ALONG THIS ROAD TURNING LEFT JUST AFTER THE SPORTS GROUND, CONTINEU PASSING KWASAWOTI, AT THE T-JUNCTION TURN RIGHT PROCEEDING UNTIL THE T-JUNCTION WHICH BECOMES WESTHAM DRIVE, TURN RIGHT PASSING THE SPORTS GROUND, TURN LEFT INTO M25. 12.19 1.4 MTSHEBHENI TO DURBAN VIA NGOQOKAZI. NGOQOKAZI TO DURBAN.

FROM THE STARTING POINT AT EMTSHEBHENI TAXI RANK ON MR25/MR93,ALONG MR93 AROUND THE CIRCLE, TURNING RIGHT INTO M27, ALONG M27, LEFT INTO MR93/M25, ALONG M25, INTO KWA-MASHU HIGHWAY(M25), TURN RIGHT INTO N2, ALONG THE N2, TURN LEFT INTO THE M21 (INANDA ROAD)OFF-RAMP, LEFT INTO M21, INTO SEA COW LAKE ROAD, RIGHT INTO NORTH COAST ROAD, INTO SOLDIER'S WAY AND PROCEED TO SOLDIER'S WAY TAXI RANK, OR RIGHT INTO LEOPOLD STREET, RIGHT INTO WARWICK AVENUE, INTO CENTENARY ROAD AND PROCEED TO CENTENARY ROAD TAXI RANK.

		<b>transport</b> Department: Transport Province of KwaZulu-Nata	1	GAZETTE LGKZNG71-2018-JAN REGION: ALL
12.20	CONGO T FROM TH CIRCLE, 1 PROCEEL TURN LEF (R12), INT (RIGHT IN PROCEEL ALTERNA UMGENI F INTO BAY SOLDIER' SOLDIER' SOLDIER' LEFT INTO TO CENTI LEFT INTO TO CENTI	TURNING RIGHT INTO M27 TO CONGO AND RETURN T INTO MR93, ALONG MR O UMGENI ROAD,-(INTO S ITO LEOPOLD STREET, RIG D TO CENTENARY ROAD T TIVELY ROAD,-(LEFT INTO ARGYLI Y TERRACE, RIGHT INTO S S WAY, RIGHT INTO QUEE S WAY TAXI RANK).SOLDI D LEOPOLD STREET, RIGH ENARY ROAD TAXI RANK. D LEOPOLD SREET, RIGH ENARY ROAD TAXI RANK.	STHEBHENI TAXI RANK ON M25/MR93, A , ALONG M27, TURNING RIGHT INTO UN- NALONG THE SAME ROUTE TURNING LE 93, INTO KWAMASHU HIGHWAY (M25), IN OLDIER'S WAY AND PROCEED TO SOLD GHT INTO WARWICK AVENUE, INTO CEN	NAMED ROAD AND IFT INTO M27, ALONG M27, TO NORTH COAST ROAD IER'S WAY TAXI RANK), OR TENARY ROAD, AND NTO POINT ROAD, RIGHT E ROAD, LEFT INTO INTO RUSSEL STREET, INTO RU
12.21		ANDA TO POINTS WITHIN F NG UP OR SETTING DOWN	PROVINCE OF KZN ONLY, I OF PASSENGERS EN ROUTE	
12.22	TURNING	RIGHT INTO M27, AND PR 93, ALONG MR93, INTO KW O INANDA ROAD (M21) OFI	N MR25/MR93, ALONG MR93, AROUND TH OCEED TO AMATIKWE(SS), AND RETURN AMASHU HIGHWAY(M25), ALONG M25, R F-RAMP, LEFT INT INTO INANDA ROAD, A NORTH COAST ROAD, INTO UMGENI RO	N ALONG M27, TURN LEFT IGHT INTO N2, ALONG N2, LONG INANDA ROAD, INTO
12.23	FROM KW	AMASHU TO JOHANNESB	URG DIRECT RETURN	

		<b>transport</b> Department: Transport <b>Province of KwaZulu-Natal</b>		GAZETTE LGKZNG71-2018-JAN REGION: ALL
1)	Application	Number: APP0095379	2)	Gazette Number: LGKZNG71-2018-JAN
·	Applicant: S ID NO. 55082 Association:		4)	Applicant Address: 7 DOUGLAS RD DURBAN NORTH KWA-ZULU NATAL 4051
		ence Holder: NOT APPLICABLE APPLICABLE	6)	Existing Licence Holder Address: NOT APPLICABLE
7)	Type of appl	ication: NEW OPERATING LICENCE	8)	Operating Licence Number: NOTAVAILABLE
9)	Vehicle Type	e: MINIBUS	10)	1 X 13 (SEATED) + 0 (STANDING)
11)	Region: GRE	EATER NORTH		
12.1	FROM DL	JRBAN TO EASTLONDON DIRECT RETURN		
12.2	FROM DL	JRBAN TO EAST LONDON DIRECT RETURN		
12.3	from inan	da ( DURBAN) TO JOHANNESBURG		
12.4	4 FROM INANDA ( DURBAN ) TO JOHANNESBURG			
12.5	.5 RETURN ROUTES: DURBAN TO INANDA (EMTSHEBHENI TAXI RANK)			AXI RANK)
	3.1. FROM SOLDIERS WAY TAXI RANK, RIGHT INTO FIELD STREET, INTO ALBERT STREET, INTO UMGENI ROAD (R102) INTO NORTH COAST ROAD, INTO KWAMASHU HIGHWAY (M25), INTO MR93 AND PROCEED TO EMTSHEBHENI TAXI RANK AND TO ANY OF THE STARTING POINTS MENTIONED IN THE FORWARD JOURNEY.			KWAMASHU HIGHWAY (M25), INTO MR93 AND THE STARTING POINTS MENTIONED IN THE
	ALONG T		NG TH	REET, INTO CANNONGATE ROAD INTO THE N3, E N2, LEFT INTO KWAMASHU HIGHWAY (M25), VERSE TO THE STARTING POINT.
12.6	FROM CE	ENTENARY ROAD TAXI RANK.		
	ROAD, IN EMTSHEI	TO MARKET ROAD, LEFT INTO ALICE STRE ITO NORTH COAST ROAD, INTO KWAMASH BHENI TAXI RANK AND TO ANY OF THE ST/ Y IN REVERSE.	U HIG	EFT INTO ALBERT STREET INTO UMGENI HWAY (M25) INTO M93, PROCEED TO G POINTS MENTIONED ON THE FORWARD
	OR			
	ROAD, IN	TO THE N3 ALONG THE N3 (WEST BOUND) HU HIGHWAY (M25), ALONG THE M25 AND	, ÎNTC	HT INTO LEOPOLD STREET, INTO CANONGATE THE N2 ALONG THE N2, LEFT INTO EED A IN (1.5) ABOVE IN REVERSE TO THE
12.7	THE MR9			N:VIA NORTH COAST ROAD:INTO MR93,ALONG 5,INTO NORTH COAST ROAD, INTO UMGENI
12.8	1. MTSEE	BHENI TO DURBAN VIA EKUKHANYENI.		
	FROM EN CIRCLE, RETURN ALONG M LEFT INT	ALONG M27, TURNING LEFT INTO MR93, A	ALÓN LONG ING LI AD, R	IG M27 AND PROCEED INTO EKUKHANYENI, MR93, INTO KWAMASHU HIGHWAY(M25), EFT AT THE OFF-RAMP TO M21(INANDA ROAD), IGHT INTO NORTH COAST ROAD, INTO

		<b>transport</b> Department: Transport <b>Province of KwaZulu-Natal</b>		GAZETTE LGKZNG71-2018-JAN REGION: ALL
12.9	FROM EM ALONG M RETURN HIGHWAY INANDA F	127, PASSING HLOLOHOLO A TO M27, ALONG M27, LEFT I ((M25), ALONG M25, RIGHT I ROAD, ALONG INANDA ROAL	MR25/MR93, AROUND THE CIRCLE, TUI AND PROCEED ALONG ALONG ROAD TO INTO MR93, ALONG MR93, INTO MR936, INTO THE N2, LEFT INTO INANDA ROAD D, INTO SEA COW LAKE ROAD, RIGHT IN AS PER (1.4) OR (1.5) BELOW.	O NYONI THWELENYE, AND INTO KWAMASHU (M21) OFF-RAMP, LEFT INTO
12.10	FROM TH CIRCLE, F (D138), AI	E STARTING POINT AT EMS PROCEED STRAIGHT PASSI LONG NEWLANDS EXPRESS ENI) STORE TO EMEPHENI.	CHOBENI (INANDA) / GWALA'S HOUSE THABHENI TAXI RANK ON M25/MR93, AI NG INANDA POLICE STATION, ALONG N S WAY, TURNING LEFT INTO DALMENY F	EWLANDS EXPRESS WAY
	NEWLANI INTO MRS N2,LEFT I ROAD, RI OFF-RAM AND CON	DS EXPRESS WAY TO GWAL 93, ALONG MR93, INTO KWA INTO M25 OFF-RAMP, (LEFT GHT INTO NORTH COAST R IP, TURN LEFT INTO M19 (UM ITINUE AS PER (1.4) OR (1.5)	LEFT INTO NEWLANDS EXPRESS WAY, LA'S HOUSE AND RETURN ALONG NEWI MASHU HIGHWAY (M25), ALONG M25, R INTO M21 (INANDA ROAD), ALONG M21 OAD, RIGHT INTO NORTH COAST ROAD MGENI ROAD) INTO UMGENI ROAD (R10 ).	LANDS EXPRESS WAY, CIGHT INTO N2, ALONG , INTO SEA COW LAKE O OR PROCEED ALONG THE
12.11	FROM TH INTO NEV CONTINU ALONG T TURN LEI CONTINU	VLANDA EXPRESS WAY (P1 E ALONG THE ROADP138, T HE ROAD TURNING RIGHT I FT NEAR THE OLD POST OF E PASSING VUSUKUKHANY D UNTIL THE T-JUNCTION W	HENI ON M25/MR93, ALONG MR93 PASS 38), ALONG P138, TURING RIGHT AFTEF "URNING RIGHT AFTER PASSING EMAS" NTO OLD MACHOBENI ROAD, ALONG O FICE BUILDING AND CONTINUE PASSIN A PRIMARY SCHOOL. AT THE T-JUNCTION (ITH M27 AND PROCEED TO EMTSHEBH	R PASSING EMASTEBHENI, TEBHISINI, CONTINUE LD MACHOBENI ROAD, IG ZIMELENI STORE ON WITH M27 AND
12.12	NAMIBIA FROM TH CIRCLE, F TURNING NAMIBIA, NEWLANI KWAMAS CONTINU	PROCEED STRAIGHT PASSI INTO F16 TREE ROAD, ALO CONTINUE ALONG AN UN-N DS EXPRESS WAY, ALONG N HU HIGHWAY (M25), ALONG E ALONG THE OFF-RAMP TO	IBIA (INANDA): SHEBHENI TAXI RANK ON M25/MR93, AI NG INANDA POLICE STATION, ALONG N NG F16 TREE ROAD, TURNING LEFT IN VAMED ROAD, TURN RIGHT INTO F16 TF NEWLANDS EXPRESS WAY, INTO MR93, M25, TURN RIGHT INTO N2, ALONG N2, O THE INTERSECTION WITH M19 (UMGE JMGENI ROAD AND CONTINUE AS PER	EWLANDS EXPRESS WAY, TO AN UN-NAMED ROAD TO REE ROAD, RIGHT INTO , ALONG MR93, INTO , LEFT INTO M21 OFF-RAMP, ENI ROAD), LEFT INTO M19,
12.13	M25/MR93 PASSING ALONG B BHEKUZU JUST BEF DRIVE, TU	3, ALONG THE M25, PASSING INANDA POLICE STATION-( HEKUZULU DRIVE, TURN LE JLU DRIVE OR TURNING LEF FORE ETHEMBENI BUTCHEF	INI/ NONHLANHLA'S PLACE FROM EMTS G THE TRAFFIC CIRCLE, INTO NEWLANI INTO EMASTEBHISINI OR TURN LEFT IN EFT INTO A ROAD LEADING TO NAMIBIA FT INTO ITHENDE DRIVE PASSING THE I RY, ALONG THIS ROAD UNTIL THE T-JUN J DRIVE, RIGHT INTO P138 AND PROCES	DS EXPRESS WAY (P138), ITO BHEKUZULU DRIVE, AND RETURN TURNING TO FIRST LEFT, TURNING LEFT ICTION WITH BHEKUZULU
12.14	INTO KW/ OFF-RAM UMHLAN(	AMASHU HIGHWAY (M25), A IP TO THE M41, RIGHT INTO GA ROCKS DRIVE, LEFT INT	KS :FROM EMTSHEBHENI TAXI RANK ON LONG THE M25, LEFT INTO THE N2, ALC THE M41, ALONG THE M41, LEFT INTO A O UMHLANGA ROCKS DRIVE, INTO LIGH AXI RANK ON TANAGER WAY.	ONG THE N2, LEFT INTO AN AN OFF-RAMP TO



transport Department:

Transport



**REGION: ALL** 

12.15 FROM ANY OF THE ABOVE ROUTES IN 1 TO DURBAN: VIA SPHAGHETTI JUNCTION. INTO MR93, ALONG MR93, INTO KWAMASHU HIGHWAY (M25), ALONG M25 TURN RIGHT INTO THE N2, ALONG THE N2, LEFT INTO THE N3 ON RAMP, ALONG THE N3, INTO OLD DUTCH ROAD ? (LEFT INTO CENTENARY ROAD AND PROCEED TO CENTENARY ROAD TAXI RANK) OR (INTO ALICE STREET, RIGHT INTO SOLDIERS WAY AND PROCEED TO SOLDIERS WAY TAXI RANK AND RETURN AS FOLLOWS: RETURN ROUTES: 4.1. FROM CENTENARY ROAD TAXI RANK RETURN TO WESTERN FREEWAY, M3 AND RETURN TO STARTING POINT ALONG THE SAME ROUTE IN REVERSE. 4.2. FROM SOLDIERS WAY TAXI RANK INTO PINE STREET AND PROCEED TO THE WESTERN FREEWAY (N3) AND RETURN TO THE STARTING POINT AS IN 4.1 5. FROM ANY OF THE ABOVE STARTING POINTS TO DURBAN : VIA NORTH COAST ROAD: INTO MR93, ALONG THE MR93, INTO KWAMASHU HIGHWAY (M25), ALONG M25, INTO NORTH COAST ROAD, INTO UMGENI ROAD AND CONTINUE AS PER(1.4) OR (1.5) ABOVE. 12.16 FROM EMTSHEBHENI TAXI RANK ON M25/MR93, ALONG MR93, INTO KWAMASHU HIGHWAY (M25), ALONG THE M25, LEFT INTO THE N2, ALONG THE N2, LEFT INTO AN OFF-RAMP TO THE M41, RIGHT INTO THE M41, ALONG THE M41, LEFT INTO AN OFF-RAMP TO UMHLANGA ROCKS DRIVE, LEFT INTO UMHLANGA ROCKS DRIVE, INTO LIGHTHOUSE ROAD, LEFT INTO TANAGER WAY TO THE APPROVED TAXI RANK IN TANAGER WAY. RETURN ROUTE: UMHLANGA ROCKS TO EMTSHEBHENI FROM AN APPROVED TAXI RANK IN TANAGER WAY, ALONG TANAGER WAY, RIGHT INTO LAGOON DRIVE, RIGHT INTO LIGHTHOUSE ROAD, INTO UMHLANGA ROCKS DRIVE, **ALTERNATE 1** RIGHT INTO THE ON-RAMP TO THE M41. ALONG THE M41. LEFT INTO THE N2. ALONG THE N2. LEFT INTO THE OFF-RAMP TO KWAMASHU HIGHWAY (M25), RIGHT INTO KWAMASHU HIGHWAY, ALONG M25, INTO MR93, AND PROCEED TO EMTSHEBHENI TAXI RANK ON M25/MR93. AI TERNATE 2 UMHLANGA ROCKS DRIVE, RIGHT INTO BLACKBURN ROAD, RIGHT INTO NORTH COAST ROAD, INTO KWAMASHU HIGHWAY (M25), ALONG THE M25, INTO MR93 AND PROCEED TO EMTSHEBHENI TAXI RANK ON M25/MR93. RESTRICTION NO SETTING DOWN OF PASSENGERS ON UMHLANGA ROCKS DRIVE AND BLACKBURN ROAD ON RETURN LEG, PASSENGERS TO BE DROPPED OFF ONLY ON FORWARD LEG. PUTCO DEPORT TO DURBAN VIA MSHAYAZAFE: FROM EMTSHEBHENI TAXI RANK ON M25/MR93. 12.17 ALONG M25, TURN RIGHT INTO KWAMSHAYAZAFE (OLD CASSIM STORE), PROCEED ALONG THAT ROAD, TURNING RIGHT BEFORE DEPART, PROCEED ALONG THE NARROW ROAD AND RETURN TURNING RIGHT INTO M25 AND PROCEED AS IN (1.4) OR (1.5) ABOVE. 12.18 PUTCO DEPORT/SPORTS GROUND/SAWOTIFROM: EMTSHEBHENI TAXI RANK ON M25/MR93, ALONG M25, PASSING SHEMBE MEMEORIAL/KWAMAWULA, TURN LEFT INTO A ROAD OPPOSITE THE ROAD LEADING TO THE OLD PUTCO DEPORT, ALONG THIS ROAD TURNING LEFT JUST AFTER THE SPORTS GROUND, CONTINEU PASSING KWASAWOTI, AT THE T-JUNCTION TURN RIGHT PROCEEDING UNTIL THE T-JUNCTION WHICH BECOMES WESTHAM DRIVE, TURN RIGHT PASSING THE SPORTS GROUND, TURN LEFT INTO M25. 12.19 1.4 MTSHEBHENI TO DURBAN VIA NGOQOKAZI. NGOQOKAZI TO DURBAN. FROM THE STARTING POINT AT EMTSHEBHENI TAXI RANK ON MR25/MR93, ALONG MR93 AROUND THE CIRCLE, TURNING RIGHT INTO M27, ALONG M27, LEFT INTO MR93/M25, ALONG M25, INTO KWA-MASHU HIGHWAY (M25), TURN RIGHT INTO N2, ALONG THE N2, TURN LEFT INTO THE M21 (INANDA ROAD) OFF-RAMP, LEFT INTO M21, INTO SEA COW LAKE ROAD, RIGHT INTO NORTH COAST ROAD, INTO SOLDIER'S WAY AND PROCEED TO SOLDIER'S WAY TAXI RANK, OR RIGHT INTO LEOPOLD STREET, RIGHT INTO

WARWICK AVENUE, INTO CENTENARY ROAD AND PROCEED TO CENTENARY ROAD TAXI RANK.

		<b>transport</b> Department: Transport Province of KwaZulu-Nata	al	GAZETTE LGKZNG71-2018-JAN REGION: ALL
12.20	CONGO T FROM TH CIRCLE, 1 PROCEEL TURN LEF (R12), INT (RIGHT IN PROCEEL ALTERNA UMGENI F INTO BAY SOLDIER' SOLDIER' SOLDIER' LEFT INTO TO CENTI LEFT INTO TO CENTI	TURNING RIGHT INTO M27 TO CONGO AND RETURN TO INTO MR93, ALONG MR TO UMGENI ROAD,-(INTO S ITO LEOPOLD STREET, RIG D TO CENTENARY ROAD T TIVELY ROAD,-(LEFT INTO ARGYLI TERRACE, RIGHT INTO S 'S WAY, RIGHT INTO QUEE 'S WAY TAXI RANK).SOLDI O LEOPOLD STREET, RIGH ENARY ROAD TAXI RANK. O LEOPOLD SREET, RIGH ENARY ROAD TAXI RANK.	STHEBHENI TAXI RANK ON M25/MR93, , ALONG M27, TURNING RIGHT INTO U NALONG THE SAME ROUTE TURNING 93, INTO KWAMASHU HIGHWAY (M25), OLDIER'S WAY AND PROCEED TO SOL GHT INTO WARWICK AVENUE, INTO CE	N-NAMED ROAD AND LEFT INTO M27, ALONG M27, INTO NORTH COAST ROAD LDIER'S WAY TAXI RANK), OR ENTENARY ROAD, AND O, INTO POINT ROAD, RIGHT ICE ROAD, LEFT INTO T AND PROCEED TO T, INTO RUSSEL STREET, ITENARY ROAD AND PROCEED REET, INTO RUSSEL STREET, ENARY ROAD AND PROCEED T INTO WARWICK AVENUE,
12.21		ANDA TO POINTS WITHIN F NG UP OR SETTING DOWN	PROVINCE OF KZN ONLY, I OF PASSENGERS EN ROUTE	
12.22	TURNING	; RIGHT INTO M27, AND PR 93, ALONG MR93, INTO KW O INANDA ROAD (M21) OFI	N MR25/MR93, ALONG MR93, AROUND OCEED TO AMATIKWE(SS), AND RETU AMASHU HIGHWAY(M25), ALONG M25, F-RAMP, LEFT INT INTO INANDA ROAD NORTH COAST ROAD, INTO UMGENI F	IRN ALONG M27, TURN LEFT , RIGHT INTO N2, ALONG N2, , ALONG INANDA ROAD, INTO
12.23	FROM KW	VAMASHU TO JOHANNESB	URG DIRECT RETURN	

		transport         Department:         Transport         Province of KwaZulu-Natal		<b>GAZETTE</b> LGKZNG71-2018-JAN REGION: ALL
1)	Application	Number: APP0095380	2)	Gazette Number: LGKZNG71-2018-JAN
3)	ID NO. 651	AM NDIMANDE 1285642088 n: INANDA TAXI OWNERS ASSOCIATION	4)	Applicant Address: 34 KARANTEEN NEWLANDS WEST DURBAN KWA-ZULU NATAL 4001
5)		<b>cence Holder:</b> NOT APPLICABLE <sup>-</sup> APPLICABLE	6)	Existing Licence Holder Address: NOT APPLICABLE
7)	Type of app	blication: NEW OPERATING LICENCE	8)	<b>Operating Licence Number:</b> NOTAVAILABLE
1		DE: MINIBUS REATER NORTH	10)	1 X 15 (SEATED) + 0 (STANDING)
12.1 FROM DURBAN TO EASTLONDON DIRECT RETURN				
12.2				
12.2				
12.3				
12.4				
12.5	5 RETURN ROUTES: DURBAN TO INANDA (EMTSHEBHENI TAXI RANK)			
	3.1. FROM SOLDIERS WAY TAXI RANK, RIGHT INTO FIELD STREET, INTO ALBERT STREET, INTO UMGENI ROAD (R102) INTO NORTH COAST ROAD, INTO KWAMASHU HIGHWAY (M25), INTO MR93 AND PROCEED TO EMTSHEBHENI TAXI RANK AND TO ANY OF THE STARTING POINTS MENTIONED IN THE FORWARD JOURNEY.			
	OR			
12.6	ALONG ALONG		NG TH	REET, INTO CANNONGATE ROAD INTO THE N3, IE N2, LEFT INTO KWAMASHU HIGHWAY (M25), VERSE TO THE STARTING POINT.
	ROAD, I EMTSHE	NTO MARKET ROAD, LEFT INTO ALICE STR NTO NORTH COAST ROAD, INTO KWAMASH EBHENI TAXI RANK AND TO ANY OF THE ST EY IN REVERSE.	IU HIG	HWAY (M25) INTO M93, PROCEED TO
	OR			
	ROAD, I	NTO THE N3 ALONG THE N3 (WEST BOUND SHU HIGHWAY (M25), ALONG THE M25 AND	), ÎNTC	HT INTO LEOPOLD STREET, INTO CANONGATE O THE N2 ALONG THE N2, LEFT INTO CEED A IN (1.5) ABOVE IN REVERSE TO THE
12.7	THE MR			N:VIA NORTH COAST ROAD:INTO MR93,ALONG 5,INTO NORTH COAST ROAD, INTO UMGENI
12.8	1. MTSE	BHENI TO DURBAN VIA EKUKHANYENI.		
	FROM E CIRCLE RETURN ALONG LEFT IN	N ALONG M27, TURNING LEFT INTO MR93, A M25, RIGHT INTO N2, ALONG THE N2, TURN TO INANDA ROAD, INTO SEA COW LAKE RC I ROAD AND CONTINUE AS PER(1.4) OR (1.5	, ALÓI Along NNG L DAD, R	NG M27 AND PROCEED INTO EKUKHANYENI, MR93, INTO KWAMASHU HIGHWAY(M25), EFT AT THE OFF-RAMP TO M21(INANDA ROAD), IGHT INTO NORTH COAST ROAD, INTO

		transport		GAZETTE
Se .	× R	Department: Transport		LGKZNG71-2018-JAN
- CALLER COLLEGE	AND SALES	Province of KwaZulu-Natal		REGION: ALL
12.9	NYONI TH	IWELENYE TO DURBAN		
	ALONG M RETURN HIGHWAY INANDA F	127, PASSING HLOLOHOLO A TO M27, ALONG M27, LEFT I ((M25), ALONG M25, RIGHT I ROAD, ALONG INANDA ROAL	MR25/MR93, AROUND THE CIRCLE, TUR AND PROCEED ALONG ALONG ROAD TO INTO MR93, ALONG MR93, INTO MR936, I INTO THE N2, LEFT INTO INANDA ROAD( D, INTO SEA COW LAKE ROAD, RIGHT IN AS PER (1.4) OR (1.5) BELOW.	) NYONI THWELENYE, AND INTO KWAMASHU M21) OFF-RAMP, LEFT INTO
12.10	EMSTHEE	3HENI TO DURBAN VIA EMA	CHOBENI (INANDA) / GWALA'S HOUSE	
	CIRCLE, F (D138), AL	PROCEED STRAIGHT PASSI	THABHENI TAXI RANK ON M25/MR93, AL NG INANDA POLICE STATION, ALONG NI 3 WAY, TURNING LEFT INTO DALMENY R	EWLANDS EXPRESS WAY
	RETURN.			
	NEWLAND INTO MR9 N2,LEFT I ROAD, RI9 OFF-RAM	DS EXPRESS WAY TO GWAL 03, ALONG MR93, INTO KWA NTO M25 OFF-RAMP, (LEFT GHT INTO NORTH COAST R	LEFT INTO NEWLANDS EXPRESS WAY, LA'S HOUSE AND RETURN ALONG NEWL MASHU HIGHWAY (M25), ALONG M25, RI INTO M21 (INANDA ROAD), ALONG M21, OAD, RIGHT INTO NORTH COAST ROAD MGENI ROAD) INTO UMGENI ROAD (R102 ).	ANDS EXPRESS WAY, IGHT INTO N2, ALONG INTO SEA COW LAKE OR PROCEED ALONG THE
12.11	NGONGC	WENI TO DURBAN		
	INTO NEV CONTINU ALONG TI TURN LEF CONTINU	VLANDA EXPRESS WAY (P1 E ALONG THE ROADP138, T HE ROAD TURNING RIGHT II T NEAR THE OLD POST OF E PASSING VUSUKUKHANY O UNTIL THE T-JUNCTION W	HENI ON M25/MR93, ALONG MR93 PASSI 38), ALONG P138, TURING RIGHT AFTER TURNING RIGHT AFTER PASSING EMAST NTO OLD MACHOBENI ROAD, ALONG OL FICE BUILDING AND CONTINUE PASSING A PRIMARY SCHOOL. AT THE T-JUNCTIC (ITH M27 AND PROCEED TO EMTSHEBHE	E PASSING EMASTEBHENI, EBHISINI, CONTINUE LD MACHOBENI ROAD, G ZIMELENI STORE DN WITH M27 AND
12.12	NAMIBIA FROM TH CIRCLE, F TURNING NAMIBIA, NEWLANI KWAMASI CONTINU	PROCEED STRAIGHT PASSI INTO F16 TREE ROAD, ALO CONTINUE ALONG AN UN-N DS EXPRESS WAY, ALONG N HU HIGHWAY (M25), ALONG E ALONG THE OFF-RAMP TO	IBIA (INANDA): SHEBHENI TAXI RANK ON M25/MR93, AL NG INANDA POLICE STATION, ALONG NI DNG F16 TREE ROAD, TURNING LEFT INT VAMED ROAD, TURN RIGHT INTO F16 TR NEWLANDS EXPRESS WAY, INTO MR93, M25, TURN RIGHT INTO N2, ALONG N2, O THE INTERSECTION WITH M19 (UMGE JMGENI ROAD AND CONTINUE AS PER (	EWLANDS EXPRESS WAY, O AN UN-NAMED ROAD TO EE ROAD, RIGHT INTO ALONG MR93, INTO LEFT INTO M21 OFF-RAMP, NI ROAD), LEFT INTO M19,
12.13	M25/MR93 PASSING ALONG BI BHEKUZU JUST BEF DRIVE, TU	3, ALONG THE M25, PASSING INANDA POLICE STATION-( HEKUZULU DRIVE, TURN LE JLU DRIVE OR TURNING LEF FORE ETHEMBENI BUTCHEF	INI/ NONHLANHLA'S PLACE FROM EMTS G THE TRAFFIC CIRCLE, INTO NEWLANE INTO EMASTEBHISINI OR TURN LEFT IN EFT INTO A ROAD LEADING TO NAMIBIA FT INTO ITHENDE DRIVE PASSING THE F RY, ALONG THIS ROAD UNTIL THE T-JUN J DRIVE, RIGHT INTO P138 AND PROCEE	DS EXPRESS WAY (P138), TO BHEKUZULU DRIVE, AND RETURN TURNING TO FIRST LEFT, TURNING LEFT ICTION WITH BHEKUZULU
12.14	INTO KWA OFF-RAM UMHLANO	AMASHU HIGHWAY (M25), A P TO THE M41, RIGHT INTO GA ROCKS DRIVE, LEFT INT	KS :FROM EMTSHEBHENI TAXI RANK ON LONG THE M25, LEFT INTO THE N2, ALO THE M41, ALONG THE M41, LEFT INTO A O UMHLANGA ROCKS DRIVE, INTO LIGH AXI RANK ON TANAGER WAY.	NG THE N2, LEFT INTO AN AN OFF-RAMP TO



transport

Transport



REGION: ALL

Province of KwaZulu-Natal 12.15 FROM ANY OF THE ABOVE ROUTES IN 1 TO DURBAN: VIA SPHAGHETTI JUNCTION. INTO MR93, ALONG MR93, INTO KWAMASHU HIGHWAY (M25), ALONG M25 TURN RIGHT INTO THE N2, ALONG THE N2, LEFT INTO THE N3 ON RAMP, ALONG THE N3, INTO OLD DUTCH ROAD ? (LEFT INTO CENTENARY ROAD AND PROCEED TO CENTENARY ROAD TAXI RANK) OR (INTO ALICE STREET, RIGHT INTO SOLDIERS WAY AND PROCEED TO SOLDIERS WAY TAXI RANK AND RETURN AS FOLLOWS: **RETURN ROUTES:** 4.1. FROM CENTENARY ROAD TAXI RANK RETURN TO WESTERN FREEWAY, M3 AND RETURN TO STARTING POINT ALONG THE SAME ROUTE IN REVERSE. 4.2. FROM SOLDIERS WAY TAXI RANK INTO PINE STREET AND PROCEED TO THE WESTERN FREEWAY (N3) AND RETURN TO THE STARTING POINT AS IN 4.1 5. FROM ANY OF THE ABOVE STARTING POINTS TO DURBAN : VIA NORTH COAST ROAD: INTO MR93, ALONG THE MR93, INTO KWAMASHU HIGHWAY (M25), ALONG M25, INTO NORTH COAST ROAD, INTO UMGENI ROAD AND CONTINUE AS PER(1.4) OR (1.5) ABOVE. 12.16 FROM EMTSHEBHENI TAXI RANK ON M25/MR93, ALONG MR93, INTO KWAMASHU HIGHWAY (M25), ALONG THE M25, LEFT INTO THE N2, ALONG THE N2, LEFT INTO AN OFF-RAMP TO THE M41, RIGHT INTO THE M41, ALONG THE M41, LEFT INTO AN OFF-RAMP TO UMHLANGA ROCKS DRIVE, LEFT INTO UMHLANGA ROCKS DRIVE, INTO LIGHTHOUSE ROAD, LEFT INTO TANAGER WAY TO THE APPROVED TAXI RANK IN TANAGER WAY. RETURN ROUTE: UMHLANGA ROCKS TO EMTSHEBHENI FROM AN APPROVED TAXI RANK IN TANAGER WAY, ALONG TANAGER WAY, RIGHT INTO LAGOON DRIVE, RIGHT INTO LIGHTHOUSE ROAD, INTO UMHLANGA ROCKS DRIVE, ALTERNATE 1 RIGHT INTO THE ON-RAMP TO THE M41. ALONG THE M41. LEFT INTO THE N2. ALONG THE N2. LEFT INTO THE OFF-RAMP TO KWAMASHU HIGHWAY (M25), RIGHT INTO KWAMASHU HIGHWAY, ALONG M25, INTO MR93, AND PROCEED TO EMTSHEBHENI TAXI RANK ON M25/MR93. AI TERNATE 2 UMHLANGA ROCKS DRIVE, RIGHT INTO BLACKBURN ROAD, RIGHT INTO NORTH COAST ROAD, INTO KWAMASHU HIGHWAY (M25), ALONG THE M25, INTO MR93 AND PROCEED TO EMTSHEBHENI TAXI RANK ON M25/MR93. RESTRICTION NO SETTING DOWN OF PASSENGERS ON UMHLANGA ROCKS DRIVE AND BLACKBURN ROAD ON RETURN LEG, PASSENGERS TO BE DROPPED OFF ONLY ON FORWARD LEG. PUTCO DEPORT TO DURBAN VIA MSHAYAZAFE: FROM EMTSHEBHENI TAXI RANK ON M25/MR93. 12.17 ALONG M25, TURN RIGHT INTO KWAMSHAYAZAFE (OLD CASSIM STORE), PROCEED ALONG THAT ROAD, TURNING RIGHT BEFORE DEPART, PROCEED ALONG THE NARROW ROAD AND RETURN TURNING RIGHT INTO M25 AND PROCEED AS IN (1.4) OR (1.5) ABOVE. PUTCO DEPORT/SPORTS GROUND/SAWOTIFROM: EMTSHEBHENI TAXI RANK ON M25/MR93, ALONG 12.18 M25, PASSING SHEMBE MEMEORIAL/KWAMAWULA, TURN LEFT INTO A ROAD OPPOSITE THE ROAD LEADING TO THE OLD PUTCO DEPORT, ALONG THIS ROAD TURNING LEFT JUST AFTER THE SPORTS GROUND, CONTINEU PASSING KWASAWOTI, AT THE T-JUNCTION TURN RIGHT PROCEEDING UNTIL THE T-JUNCTION WHICH BECOMES WESTHAM DRIVE, TURN RIGHT PASSING THE SPORTS GROUND, TURN LEFT INTO M25. 12.19 1.4 MTSHEBHENI TO DURBAN VIA NGOQOKAZI. NGOQOKAZI TO DURBAN. FROM THE STARTING POINT AT EMTSHEBHENI TAXI RANK ON MR25/MR93, ALONG MR93 AROUND THE

FROM THE STARTING POINT AT EMTSHEBHENI TAXI RANK ON MR25/MR93,ALONG MR93 AROUND THE CIRCLE, TURNING RIGHT INTO M27, ALONG M27, LEFT INTO MR93/M25, ALONG M25, INTO KWA-MASHU HIGHWAY(M25), TURN RIGHT INTO N2, ALONG THE N2, TURN LEFT INTO THE M21 (INANDA ROAD)OFF-RAMP, LEFT INTO M21, INTO SEA COW LAKE ROAD, RIGHT INTO NORTH COAST ROAD, INTO SOLDIER'S WAY AND PROCEED TO SOLDIER'S WAY TAXI RANK, OR RIGHT INTO LEOPOLD STREET, RIGHT INTO WARWICK AVENUE, INTO CENTENARY ROAD AND PROCEED TO CENTENARY ROAD TAXI RANK.

		<b>transport</b> Department: Transport Province of KwaZulu-Nata	1	GAZETTE LGKZNG71-2018-JAN REGION: ALL
12.20	CONGO T FROM TH CIRCLE, 1 PROCEEL TURN LEF (R12), INT (RIGHT IN PROCEEL ALTERNA UMGENI F INTO BAY SOLDIER' SOLDIER' SOLDIER' TO CENTI LEFT INTO TO CENTI	TURNING RIGHT INTO M27 TO CONGO AND RETURN T INTO MR93, ALONG MR O UMGENI ROAD,-(INTO S ITO LEOPOLD STREET, RIG D TO CENTENARY ROAD T TIVELY ROAD,-(LEFT INTO ARGYLI TERRACE, RIGHT INTO S S WAY, RIGHT INTO QUEE S WAY TAXI RANK).SOLDII D LEOPOLD STREET, RIGH ENARY ROAD TAXI RANK. D LEOPOLD SREET, RIGHT ENARY ROAD TAXI RANK.	STHEBHENI TAXI RANK ON M25/MR93, A , ALONG M27, TURNING RIGHT INTO UN-I NALONG THE SAME ROUTE TURNING LE 93, INTO KWAMASHU HIGHWAY (M25), IN OLDIER'S WAY AND PROCEED TO SOLDI GHT INTO WARWICK AVENUE, INTO CEN	NAMED ROAD AND FT INTO M27, ALONG M27, TO NORTH COAST ROAD ER'S WAY TAXI RANK), OR TENARY ROAD, AND NTO POINT ROAD, RIGHT E ROAD, LEFT INTO ND PROCEED TO INTO RUSSEL STREET, NARY ROAD AND PROCEED ET, INTO RUSSEL STREET, IARY ROAD AND PROCEED ITO WARWICK AVENUE,
12.21		ANDA TO POINTS WITHIN F NG UP OR SETTING DOWN	PROVINCE OF KZN ONLY, I OF PASSENGERS EN ROUTE	
12.22	TURNING	RIGHT INTO M27, AND PR 93, ALONG MR93, INTO KW O INANDA ROAD (M21) OFF	N MR25/MR93, ALONG MR93, AROUND TH OCEED TO AMATIKWE(SS), AND RETURN AMASHU HIGHWAY(M25), ALONG M25, RI F-RAMP, LEFT INT INTO INANDA ROAD, A NORTH COAST ROAD, INTO UMGENI RO	N ALONG M27, TURN LEFT IGHT INTO N2, ALONG N2, LONG INANDA ROAD, INTO
12.23	FROM KW	AMASHU TO JOHANNESB	URG DIRECT RETURN	

		<b>transport</b> Department: Transport Province of KwaZulu-Natal		<b>GAZETTE</b> LGKZNG71-2018-JAN REGION: ALL
1)	Application I	Number: APP0095383	2)	Gazette Number: LGKZNG71-2018-JAN
'	Applicant: C ID NO. 56110 Association:		4)	Applicant Address: 526 OHLANGA TOWNSHIP INANDA KWA-ZULU NATAL 4001
	Existing Lice ID NO. NOT /	ence Holder: NOT APPLICABLE APPLICABLE	6)	Existing Licence Holder Address: NOT APPLICABLE
7)	Type of appl	ication: NEW OPERATING LICENCE	8)	Operating Licence Number: NOTAVAILABLE
9)	Vehicle Type	: MINIBUS	10)	1 X 15 (SEATED) + 0 (STANDING)
11)		ATER NORTH		
12.1	FROM DU	IRBAN TO EASTLONDON DIRECT RETURN		
12.2	2 FROM DURBAN TO EAST LONDON DIRECT RETURN			
12.3	3 from inanda ( DURBAN) TO JOHANNESBURG			
12.4	FROM INANDA ( DURBAN ) TO JOHANNESBURG			
12.5	RETURN ROUTES: DURBAN TO INANDA (EMTSHEBHENI TAXI RANK)			FAXI RANK)
	3.1. FROM SOLDIERS WAY TAXI RANK, RIGHT INTO FIELD STREET, INTO ALBERT STREET, INTO UMGENI ROAD (R102) INTO NORTH COAST ROAD, INTO KWAMASHU HIGHWAY (M25), INTO MR93 AND PROCEED TO EMTSHEBHENI TAXI RANK AND TO ANY OF THE STARTING POINTS MENTIONED IN THE FORWARD JOURNEY.			
	OR			
	ALONG T		NG TH	REET, INTO CANNONGATE ROAD INTO THE N3, IE N2, LEFT INTO KWAMASHU HIGHWAY (M25), VERSE TO THE STARTING POINT.
12.6	FROM CE	NTENARY ROAD TAXI RANK.		
	ROAD, IN EMTSHEE	TO MARKET ROAD, LEFT INTO ALICE STRE TO NORTH COAST ROAD, INTO KWAMASH BHENI TAXI RANK AND TO ANY OF THE ST ( IN REVERSE.	IU HIG	EFT INTO ALBERT STREET INTO UMGENI HWAY (M25) INTO M93, PROCEED TO G POINTS MENTIONED ON THE FORWARD
	OR			
	ROAD, IN	TO THE N3 ALONG THE N3 (WEST BOUND) HU HIGHWAY (M25), ALONG THE M25 AND	), ÎNTC	HT INTO LEOPOLD STREET, INTO CANONGATE O THE N2 ALONG THE N2, LEFT INTO CEED A IN (1.5) ABOVE IN REVERSE TO THE
12.7	THE MR9			N:VIA NORTH COAST ROAD:INTO MR93,ALONG 5,INTO NORTH COAST ROAD, INTO UMGENI
12.8	1. MTSEB	HENI TO DURBAN VIA EKUKHANYENI.		
	FROM EM CIRCLE, F RETURN ALONG M LEFT INT	PROCEED AND TURNING RIGHT INTO M27, ALONG M27, TURNING LEFT INTO MR93, A	, ALÓN LONG ING LI AD, R	EFT AT THE OFF-RAMP TO M21(INANDA ROAD), IGHT INTO NORTH COAST ROAD, INTO

		transport Department:		GAZETTE LGKZNG71-2018-JAN
	ALLE SALLE	Transport Province of KwaZulu-Natal		REGION: ALL
12.9	NYONI TH	IWELENYE TO DURBAN		
	ALONG M RETURN HIGHWAY INANDA F	27, PASSING HLOLOHOLO A TO M27, ALONG M27, LEFT II '(M25), ALONG M25, RIGHT II 'OAD, ALONG INANDA ROAD	MR25/MR93, AROUND THE CIRCLE, TUF ND PROCEED ALONG ALONG ROAD TO NTO MR93, ALONG MR93, INTO MR936, I NTO THE N2, LEFT INTO INANDA ROAD( ), INTO SEA COW LAKE ROAD, RIGHT IN AS PER (1.4) OR (1.5) BELOW.	NYONI THWELENYE, AND NTO KWAMASHU M21) OFF-RAMP, LEFT INTO
12.10	EMSTHEE	BHENI TO DURBAN VIA EMAG	CHOBENI (INANDA) / GWALA'S HOUSE	
	CIRCLE, F (D138), AL	PROCEED STRAIGHT PASSIN	THABHENI TAXI RANK ON M25/MR93, AL NG INANDA POLICE STATION, ALONG NI WAY, TURNING LEFT INTO DALMENY R	EWLANDS EXPRESS WAY
	RETURN.			
	NEWLANI INTO MRS N2,LEFT I ROAD, RI OFF-RAM	DS EXPRESS WAY TO GWAL 03, ALONG MR93, INTO KWAI NTO M25 OFF-RAMP, (LEFT GHT INTO NORTH COAST RO	LEFT INTO NEWLANDS EXPRESS WAY, A'S HOUSE AND RETURN ALONG NEWL MASHU HIGHWAY (M25), ALONG M25, RI INTO M21 (INANDA ROAD), ALONG M21, DAD, RIGHT INTO NORTH COAST ROAD IGENI ROAD) INTO UMGENI ROAD (R102	ANDS EXPRESS WAY, GHT INTO N2, ALONG INTO SEA COW LAKE OR PROCEED ALONG THE
12.11	NGONGC	WENI TO DURBAN		
	INTO NEV CONTINU ALONG TI TURN LEF CONTINU	VLANDA EXPRESS WAY (P13 E ALONG THE ROADP138, T HE ROAD TURNING RIGHT IN T NEAR THE OLD POST OFI E PASSING VUSUKUKHANY/ O UNTIL THE T-JUNCTION W	ENI ON M25/MR93, ALONG MR93 PASSI 38), ALONG P138, TURING RIGHT AFTER URNING RIGHT AFTER PASSING EMAST VTO OLD MACHOBENI ROAD, ALONG OL FICE BUILDING AND CONTINUE PASSING A PRIMARY SCHOOL. AT THE T-JUNCTIO TH M27 AND PROCEED TO EMTSHEBHE	PASSING EMASTEBHENI, EBHISINI, CONTINUE D MACHOBENI ROAD, G ZIMELENI STORE DN WITH M27 AND
12.12	NAMIBIA FROM TH CIRCLE, F TURNING NAMIBIA, NEWLANI KWAMASI CONTINU	PROCEED STRAIGHT PASSIN INTO F16 TREE ROAD, ALOI CONTINUE ALONG AN UN-N DS EXPRESS WAY, ALONG N HU HIGHWAY (M25), ALONG E ALONG THE OFF-RAMP TO	BIA (INANDA): SHEBHENI TAXI RANK ON M25/MR93, AL NG INANDA POLICE STATION, ALONG NI NG F16 TREE ROAD, TURNING LEFT INT AMED ROAD, TURN RIGHT INTO F16 TR IEWLANDS EXPRESS WAY, INTO MR93, M25, TURN RIGHT INTO N2, ALONG N2, O THE INTERSECTION WITH M19 (UMGE IMGENI ROAD AND CONTINUE AS PER (	EWLANDS EXPRESS WAY, O AN UN-NAMED ROAD TO EE ROAD, RIGHT INTO ALONG MR93, INTO LEFT INTO M21 OFF-RAMP, NI ROAD), LEFT INTO M19,
12.13	INANDA ( M25/MR93 PASSING ALONG BI BHEKUZL JUST BEF DRIVE, TU	GLEBE/ NAMIBIA/ MASTEBHI 3, ALONG THE M25, PASSING INANDA POLICE STATION-(I HEKUZULU DRIVE, TURN LE ILU DRIVE OR TURNING LEF ORE ETHEMBENI BUTCHER	NI/ NONHLANHLA'S PLACE FROM EMTS G THE TRAFFIC CIRCLE, INTO NEWLANE NTO EMASTEBHISINI OR TURN LEFT IN FT INTO A ROAD LEADING TO NAMIBIA T INTO ITHENDE DRIVE PASSING THE F Y, ALONG THIS ROAD UNTIL THE T-JUN DRIVE, RIGHT INTO P138 AND PROCEE	HEBHENI TAXI RANK ON DS EXPRESS WAY (P138), TO BHEKUZULU DRIVE, AND RETURN TURNING TO TRST LEFT, TURNING LEFT CTION WITH BHEKUZULU
12.14	INTO KWA OFF-RAM UMHLANO	AMASHU HIGHWAY (M25), AL P TO THE M41, RIGHT INTO GA ROCKS DRIVE, LEFT INTO	XS :FROM EMTSHEBHENI TAXI RANK ON ONG THE M25, LEFT INTO THE N2, ALO THE M41, ALONG THE M41, LEFT INTO A D UMHLANGA ROCKS DRIVE, INTO LIGH XI RANK ON TANAGER WAY.	NG THE N2, LEFT INTO AN AN OFF-RAMP TO

		<b>transport</b> Department: Transport Province of KwaZulu-Nata		GAZETTE LGKZNG71-2018-JAN REGION: ALL
	INTO MRS ALONG TI CENTENA INTO SOL RETURN 4.1. FROM STARTING 4.2. FROM (N3) AND 5. FROM INTO MRS ROAD, IN	03, ALONG MR93, INTO KW HE N2, LEFT INTO THE N3 ARY ROAD AND PROCEED DIERS WAY AND PROCEE ROUTES: A CENTENARY ROAD TAXI G POINT ALONG THE SAME A SOLDIERS WAY TAXI RAI RETURN TO THE STARTIN ANY OF THE ABOVE STAR 03, ALONG THE MR93, INTO TO UMGENI ROAD AND CO	NK INTO PINE STREET AND PROCEED TO G POINT AS IN 4.1 FING POINTS TO DURBAN : VIA NORTH C( ) KWAMASHU HIGHWAY (M25), ALONG M2 NTINUE AS PER(1.4) OR (1.5) ABOVE.	URN RIGHT INTO THE N2, TCH ROAD ? (LEFT INTO NTO ALICE STREET, RIGHT TURN AS FOLLOWS: M3 AND RETURN TO THE WESTERN FREEWAY OAST ROAD: 25, INTO NORTH COAST
12.16	ALONG TI INTO THE UMHLANG TAXI RAN RETURN UMHLANG FROM AN DRIVE, RI ALTERNA INTO THE INTO MRS ALTERNA UMHLANG KWAMAS RANK ON RESTRIC NO SETTI	HE M25, LEFT INTO THE N2 M41, ALONG THE M41, LE GA ROCKS DRIVE, INTO LIG K IN TANAGER WAY. ROUTE: GA ROCKS TO EMTSHEBHI APPROVED TAXI RANK IN IGHT INTO LIGHTHOUSE R TO THE ON-RAMP TO THE OFF-RAMP TO KWAMASH 3, AND PROCEED TO EMT TE 2 GA ROCKS DRIVE, RIGHT I HU HIGHWAY (M25), ALON M25/MR93. TION ING DOWN OF PASSENGEI	N M25/MR93, ALONG MR93, INTO KWAMA 2, ALONG THE N2, LEFT INTO AN OFF-RAM FT INTO AN OFF-RAMP TO UMHLANGA RO GHTHOUSE ROAD, LEFT INTO TANAGER WAY, OAD, INTO UMHLANGA ROCKS DRIVE, M41, ALONG THE M41, LEFT INTO THE N2 U HIGHWAY (M25), RIGHT INTO KWAMAS SHEBHENI TAXI RANK ON M25/MR93. NTO BLACKBURN ROAD, RIGHT INTO NOP G THE M25, INTO MR93 AND PROCEED TO RS ON UMHLANGA ROCKS DRIVE AND BL DROPPED OFF ONLY ON FORWARD LEG	MP TO THE M41, RIGHT OCKS DRIVE, LEFT INTO WAY TO THE APPROVED RIGHT INTO LAGOON 2, ALONG THE N2, LEFT HU HIGHWAY, ALONG M25, RTH COAST ROAD, INTO D EMTSHEBHENI TAXI
12.17	PUTCO E ALONG M ROAD, TL	DEPORT TO DURBAN VIA M 125, TURN RIGHT INTO KW JRNING RIGHT BEFORE DE	ISHAYAZAFE: FROM EMTSHEBHENI TAXI AMSHAYAZAFE (OLD CASSIM STORE), PR PART, PROCEED ALONG THE NARROW F DCEED AS IN (1.4) OR (1.5) ABOVE.	RANK ON M25/MR93, COCEED ALONG THAT
12.18	M25, PAS LEADING GROUND THE T-JU	SING SHEMBE MEMEORIA TO THE OLD PUTCO DEPO , CONTINEU PASSING KWA	SAWOTIFROM: EMTSHEBHENI TAXI RANI L/KWAMAWULA, TURN LEFT INTO A ROAI DRT, ALONG THIS ROAD TURNING LEFT J ASAWOTI, AT THE T-JUNCTION TURN RIGI WESTHAM DRIVE, TURN RIGHT PASSING	D OPPOSITE THE ROAD UST AFTER THE SPORTS HT PROCEEDING UNTIL
12.19	NGOQOK FROM TH CIRCLE, 1 HIGHWAY RAMP, LE WAY AND	FURNING RIGHT INTO M27 7(M25), TURN RIGHT INTO FT INTO M21, INTO SEA C PROCEED TO SOLDIER'S	GOQOKAZI. TSHEBHENI TAXI RANK ON MR25/MR93,A ALONG M27, LEFT INTO MR93/M25, ALON V2, ALONG THE N2, TURN LEFT INTO THE DW LAKE ROAD, RIGHT INTO NORTH COA WAY TAXI RANK, OR RIGHT INTO LEOPO RY ROAD AND PROCEED TO CENTENAR	NG M25, INTO KWA-MASHU E M21 (INANDA ROAD)OFF- AST ROAD, INTO SOLDIER'S LD STREET, RIGHT INTO

		<b>transport</b> Department: Transport Province of KwaZulu-Nata	1	GAZETTE LGKZNG71-2018-JAN REGION: ALL
12.20	CONGO T FROM TH CIRCLE, T PROCEEL TURN LEI (R12), INT (RIGHT IN PROCEEL ALTERNA UMGENI I INTO BAY SOLDIER SOLDIER LEFT INTO TO CENT LEFT INTO TO CENT	TURNING RIGHT INTO M27, D TO CONGO AND RETURN FT INTO MR93, ALONG MR9 O UMGENI ROAD,-(INTO S ITO LEOPOLD STREET, RIC D TO CENTENARY ROAD T, TIVELY ROAD,-(LEFT INTO ARGYLE TERRACE, RIGHT INTO S S WAY, RIGHT INTO QUEE S WAY, RIGHT INTO QUEE O LEOPOLD STREET, RIGH ENARY ROAD TAXI RANK.	STHEBHENI TAXI RANK ON M25/MR93, J ALONG M27, TURNING RIGHT INTO UN I ALONG THE SAME ROUTE TURNING L 03, INTO KWAMASHU HIGHWAY (M25), I OLDIER'S WAY AND PROCEED TO SOLI GHT INTO WARWICK AVENUE, INTO CEI	I-NAMED ROAD AND EFT INTO M27, ALONG M27, NTO NORTH COAST ROAD DIER'S WAY TAXI RANK), OR NTENARY ROAD, AND INTO POINT ROAD, RIGHT CE ROAD, LEFT INTO AND PROCEED TO ", INTO RUSSEL STREET, "ENARY ROAD AND PROCEED EET, INTO RUSSEL STREET, ENARY ROAD AND PROCEED INTO WARWICK AVENUE,
12.21		ANDA TO POINTS WITHIN F NG UP OR SETTING DOWN	ROVINCE OF KZN ONLY, OF PASSENGERS EN ROUTE	
12.22	TURNING	RIGHT INTO M27, AND PR 93, ALONG MR93, INTO KW 0 INANDA ROAD (M21) OFF	N MR25/MR93, ALONG MR93, AROUND T OCEED TO AMATIKWE(SS), AND RETUF AMASHU HIGHWAY(M25), ALONG M25, I F-RAMP, LEFT INT INTO INANDA ROAD, NORTH COAST ROAD, INTO UMGENI R	RN ALONG M27, TURN LEFT RIGHT INTO N2, ALONG N2, ALONG INANDA ROAD, INTO
12.23	FROM KV	VAMASHU TO JOHANNESB	URG DIRECT RETURN	

	I TANK	transport Department: Fransport Province of KwaZulu-Natal		GAZETTE LGKZNG71-2018-JAN REGION: ALL		
1)	Application Nu	imber: APP0095384	2)	Gazette Number: LGKZNG71-2018-JAN		
	Applicant: TM ID NO. 830827 Association: II		4)	Applicant Address: C 379 NEWTOWN KWA-MASHU KWAZULUNATAL 4310		
	Existing Licen ID NO. NOT AF	<b>ce Holder:</b> NOT APPLICABLE PPLICABLE	6)	Existing Licence Holder Address: NOT APPLICABLE		
7)	Type of applic	ation: NEW OPERATING LICENCE	8)	Operating Licence Number: NOTAVAILABLE		
9)	Vehicle Type:	MINIBUS	10)	1 X 15 (SEATED) + 0 (STANDING)		
11)	Region: GREA	TER NORTH				
12.1	FROM DUR	BAN TO EASTLONDON DIRECT RETURN				
12.2	FROM DUR	BAN TO EAST LONDON DIRECT RETURN				
12.3	from inanda	( DURBAN) TO JOHANNESBURG				
12.4	FROM INAM	IDA ( DURBAN ) TO JOHANNESBURG				
12.5	RETURN R	OUTES: DURBAN TO INANDA (EMTSHEBI	HENI T	TAXI RANK)		
	3.1. FROM SOLDIERS WAY TAXI RANK, RIGHT INTO FIELD STREET, INTO ALBERT STREET, INTO UMGENI ROAD (R102) INTO NORTH COAST ROAD, INTO KWAMASHU HIGHWAY (M25), INTO MR93 AND PROCEED TO EMTSHEBHENI TAXI RANK AND TO ANY OF THE STARTING POINTS MENTIONED IN THE FORWARD JOURNEY.					
	OR					
	ALONG TH		NG TH	REET, INTO CANNONGATE ROAD INTO THE N3, HE N2, LEFT INTO KWAMASHU HIGHWAY (M25), VERSE TO THE STARTING POINT.		
12.6	FROM CEN	TENARY ROAD TAXI RANK.				
	RIGHT INTO MARKET ROAD, LEFT INTO ALICE STREET, LEFT INTO ALBERT STREET INTO UMGENI ROAD, INTO NORTH COAST ROAD, INTO KWAMASHU HIGHWAY (M25) INTO M93, PROCEED TO EMTSHEBHENI TAXI RANK AND TO ANY OF THE STARTING POINTS MENTIONED ON THE FORWARD JOURNEY IN REVERSE.			GHWAY (M25) INTO M93, PROCEED TO		
	OR					
	RIGHT INTO MARKET ROAD, ALONG MARKET ROAD, RIGHT INTO LEOPOLD STREET, INTO CANONGATE ROAD, INTO THE N3 ALONG THE N3 (WEST BOUND), INTO THE N2 ALONG THE N2, LEFT INTO KWAMASHU HIGHWAY (M25), ALONG THE M25 AND PROCEED A IN (1.5) ABOVE IN REVERSE TO THE STARTING.					
12.7	THE MR93,	FROM ANY OF THE ABOVE STARTING POINTS TO DURBAN:VIA NORTH COAST ROAD:INTO MR93,ALONG THE MR93, INTO KWAMASUH HIGHWAY (M25) ALONG M25,INTO NORTH COAST ROAD, INTO UMGENI ROAD AND CONTINUE AS PER (1.4)OR(1.5).				
12.8	1. MTSEBH	ENI TO DURBAN VIA EKUKHANYENI.				
	1.1 EKUKHANYENI TO DURBAN FROM EMTSHEBHENI TAXI RANK(DESPATCHING POINT)ONM25/MR93, ALONG MR93, AROUND THA CIRCLE, PROCEED AND TURNING RIGHT INTO M27, ALONG M27 AND PROCEED INTO EKUKHANYENI, RETURN ALONG M27, TURNING LEFT INTO MR93, ALONG MR93, INTO KWAMASHU HIGHWAY(M25), ALONG M25, RIGHT INTO N2, ALONG THE N2, TURNING LEFT AT THE OFF-RAMP TO M21(INANDA ROAD), LEFT INTO INANDA ROAD, INTO SEA COW LAKE ROAD, RIGHT INTO NORTH COAST ROAD, INTO UMGENI ROAD AND CONTINUE AS PER(1.4) OR (1.5)BELOW, PICKING UP AND DROPPING OFF EN ROUTE.					

		transport Department:		GAZETTE LGKZNG71-2018-JAN
	ALE SUIT	Transport Province of KwaZulu-Natal	I	REGION: ALL
12.9	NYONI TH	WELENYE TO DURBAN		
	ALONG M RETURN HIGHWAY	27, PASSING HLOLOHOLO TO M27, ALONG M27, LEFT ((M25), ALONG M25, RIGHT ROAD, ALONG INANDA ROA	I MR25/MR93, AROUND THE CIRCLE, TUR AND PROCEED ALONG ALONG ROAD TO INTO MR93, ALONG MR93, INTO MR936, I INTO THE N2, LEFT INTO INANDA ROAD( D, INTO SEA COW LAKE ROAD, RIGHT IN E AS PER (1.4) OR (1.5) BELOW.	NYONI THWELENYE, AND NTO KWAMASHU M21) OFF-RAMP, LEFT INTO
12.10	EMSTHEE	3HENI TO DURBAN VIA EMA	CHOBENI (INANDA) / GWALA'S HOUSE	
	CIRCLE, F (D138), Al	PROCEED STRAIGHT PASS	STHABHENI TAXI RANK ON M25/MR93, AL ING INANDA POLICE STATION, ALONG NE S WAY, TURNING LEFT INTO DALMENY R	EWLANDS EXPRESS WAY
	RETURN.			
	NEWLANI INTO MRS N2,LEFT I ROAD, RI OFF-RAM	DS EXPRESS WAY TO GWA 93, ALONG MR93, INTO KWA NTO M25 OFF-RAMP, (LEFT GHT INTO NORTH COAST F	ELEFT INTO NEWLANDS EXPRESS WAY, LA'S HOUSE AND RETURN ALONG NEWL AMASHU HIGHWAY (M25), ALONG M25, RI TINTO M21 (INANDA ROAD), ALONG M21, ROAD, RIGHT INTO NORTH COAST ROAD MGENI ROAD) INTO UMGENI ROAD (R102 5).	ANDS EXPRESS WAY, GHT INTO N2, ALONG INTO SEA COW LAKE OR PROCEED ALONG THE
12.11	NGONGC	WENI TO DURBAN		
	INTO NEV CONTINU ALONG TI TURN LEF CONTINU	VLANDA EXPRESS WAY (P1 E ALONG THE ROADP138, HE ROAD TURNING RIGHT FT NEAR THE OLD POST OF E PASSING VUSUKUKHANY D UNTIL THE T-JUNCTION W	HENI ON M25/MR93, ALONG MR93 PASSI 138), ALONG P138, TURING RIGHT AFTER TURNING RIGHT AFTER PASSING EMAST INTO OLD MACHOBENI ROAD, ALONG OL FFICE BUILDING AND CONTINUE PASSING (A PRIMARY SCHOOL. AT THE T-JUNCTIC VITH M27 AND PROCEED TO EMTSHEBHE	PASSING EMASTEBHENI, EBHISINI, CONTINUE D MACHOBENI ROAD, G ZIMELENI STORE DN WITH M27 AND
12.12	NAMIBIA FROM TH CIRCLE, F TURNING NAMIBIA, NEWLANI KWAMAS CONTINU	PROCEED STRAIGHT PASS INTO F16 TREE ROAD, ALC CONTINUE ALONG AN UN-I DS EXPRESS WAY, ALONG HU HIGHWAY (M25), ALONG E ALONG THE OFF-RAMP T	IIBIA (INANDA): ISHEBHENI TAXI RANK ON M25/MR93, AL ING INANDA POLICE STATION, ALONG NE DNG F16 TREE ROAD, TURNING LEFT INT NAMED ROAD, TURN RIGHT INTO F16 TR NEWLANDS EXPRESS WAY, INTO MR93, M25, TURN RIGHT INTO N2, ALONG N2, O THE INTERSECTION WITH M19 (UMGE UMGENI ROAD AND CONTINUE AS PER (	EWLANDS EXPRESS WAY, O AN UN-NAMED ROAD TO EE ROAD, RIGHT INTO ALONG MR93, INTO LEFT INTO M21 OFF-RAMP, NI ROAD), LEFT INTO M19,
12.13	M25/MR93 PASSING ALONG B BHEKUZU JUST BEF DRIVE, TU	3, ALONG THE M25, PASSIN INANDA POLICE STATION-( HEKUZULU DRIVE, TURN LE JLU DRIVE OR TURNING LE FORE ETHEMBENI BUTCHEI	IINI/ NONHLANHLA'S PLACE FROM EMTS IG THE TRAFFIC CIRCLE, INTO NEWLAND (INTO EMASTEBHISINI OR TURN LEFT IN EFT INTO A ROAD LEADING TO NAMIBIA A FT INTO ITHENDE DRIVE PASSING THE F RY, ALONG THIS ROAD UNTIL THE T-JUN U DRIVE, RIGHT INTO P138 AND PROCEE	DS EXPRESS WAY (P138), TO BHEKUZULU DRIVE, AND RETURN TURNING TO FIRST LEFT, TURNING LEFT CTION WITH BHEKUZULU
12.14	INTO KWA OFF-RAM UMHLANG	AMASHU HIGHWAY (M25), A P TO THE M41, RIGHT INTC GA ROCKS DRIVE, LEFT INT	KS :FROM EMTSHEBHENI TAXI RANK ON ALONG THE M25, LEFT INTO THE N2, ALO D THE M41, ALONG THE M41, LEFT INTO A TO UMHLANGA ROCKS DRIVE, INTO LIGH AXI RANK ON TANAGER WAY.	NG THE N2, LEFT INTO AN AN OFF-RAMP TO



transport Department:

Transport



**REGION: ALL** 

12.15 FROM ANY OF THE ABOVE ROUTES IN 1 TO DURBAN: VIA SPHAGHETTI JUNCTION. INTO MR93, ALONG MR93, INTO KWAMASHU HIGHWAY (M25), ALONG M25 TURN RIGHT INTO THE N2, ALONG THE N2, LEFT INTO THE N3 ON RAMP, ALONG THE N3, INTO OLD DUTCH ROAD ? (LEFT INTO CENTENARY ROAD AND PROCEED TO CENTENARY ROAD TAXI RANK) OR (INTO ALICE STREET, RIGHT INTO SOLDIERS WAY AND PROCEED TO SOLDIERS WAY TAXI RANK AND RETURN AS FOLLOWS: **RETURN ROUTES:** 4.1. FROM CENTENARY ROAD TAXI RANK RETURN TO WESTERN FREEWAY, M3 AND RETURN TO STARTING POINT ALONG THE SAME ROUTE IN REVERSE. 4.2. FROM SOLDIERS WAY TAXI RANK INTO PINE STREET AND PROCEED TO THE WESTERN FREEWAY (N3) AND RETURN TO THE STARTING POINT AS IN 4.1 5. FROM ANY OF THE ABOVE STARTING POINTS TO DURBAN : VIA NORTH COAST ROAD: INTO MR93, ALONG THE MR93, INTO KWAMASHU HIGHWAY (M25), ALONG M25, INTO NORTH COAST ROAD, INTO UMGENI ROAD AND CONTINUE AS PER(1.4) OR (1.5) ABOVE. 12.16 FROM EMTSHEBHENI TAXI RANK ON M25/MR93, ALONG MR93, INTO KWAMASHU HIGHWAY (M25), ALONG THE M25, LEFT INTO THE N2, ALONG THE N2, LEFT INTO AN OFF-RAMP TO THE M41, RIGHT INTO THE M41, ALONG THE M41, LEFT INTO AN OFF-RAMP TO UMHLANGA ROCKS DRIVE, LEFT INTO UMHLANGA ROCKS DRIVE, INTO LIGHTHOUSE ROAD, LEFT INTO TANAGER WAY TO THE APPROVED TAXI RANK IN TANAGER WAY. RETURN ROUTE: UMHLANGA ROCKS TO EMTSHEBHENI FROM AN APPROVED TAXI RANK IN TANAGER WAY, ALONG TANAGER WAY, RIGHT INTO LAGOON DRIVE, RIGHT INTO LIGHTHOUSE ROAD, INTO UMHLANGA ROCKS DRIVE, ALTERNATE 1 RIGHT INTO THE ON-RAMP TO THE M41. ALONG THE M41. LEFT INTO THE N2. ALONG THE N2. LEFT INTO THE OFF-RAMP TO KWAMASHU HIGHWAY (M25), RIGHT INTO KWAMASHU HIGHWAY, ALONG M25, INTO MR93, AND PROCEED TO EMTSHEBHENI TAXI RANK ON M25/MR93. AI TERNATE 2 UMHLANGA ROCKS DRIVE, RIGHT INTO BLACKBURN ROAD, RIGHT INTO NORTH COAST ROAD, INTO KWAMASHU HIGHWAY (M25), ALONG THE M25, INTO MR93 AND PROCEED TO EMTSHEBHENI TAXI RANK ON M25/MR93. RESTRICTION NO SETTING DOWN OF PASSENGERS ON UMHLANGA ROCKS DRIVE AND BLACKBURN ROAD ON RETURN LEG, PASSENGERS TO BE DROPPED OFF ONLY ON FORWARD LEG. PUTCO DEPORT TO DURBAN VIA MSHAYAZAFE: FROM EMTSHEBHENI TAXI RANK ON M25/MR93. 12.17 ALONG M25, TURN RIGHT INTO KWAMSHAYAZAFE (OLD CASSIM STORE), PROCEED ALONG THAT ROAD, TURNING RIGHT BEFORE DEPART, PROCEED ALONG THE NARROW ROAD AND RETURN TURNING RIGHT INTO M25 AND PROCEED AS IN (1.4) OR (1.5) ABOVE. PUTCO DEPORT/SPORTS GROUND/SAWOTIFROM: EMTSHEBHENI TAXI RANK ON M25/MR93, ALONG 12.18 M25, PASSING SHEMBE MEMEORIAL/KWAMAWULA, TURN LEFT INTO A ROAD OPPOSITE THE ROAD LEADING TO THE OLD PUTCO DEPORT, ALONG THIS ROAD TURNING LEFT JUST AFTER THE SPORTS GROUND, CONTINEU PASSING KWASAWOTI, AT THE T-JUNCTION TURN RIGHT PROCEEDING UNTIL THE T-JUNCTION WHICH BECOMES WESTHAM DRIVE, TURN RIGHT PASSING THE SPORTS GROUND, TURN LEFT INTO M25. 12.19 1.4 MTSHEBHENI TO DURBAN VIA NGOQOKAZI. NGOQOKAZI TO DURBAN. FROM THE STARTING POINT AT EMTSHEBHENI TAXI RANK ON MR25/MR93, ALONG MR93 AROUND THE CIRCLE, TURNING RIGHT INTO M27, ALONG M27, LEFT INTO MR93/M25, ALONG M25, INTO KWA-MASHU HIGHWAY (M25), TURN RIGHT INTO N2, ALONG THE N2, TURN LEFT INTO THE M21 (INANDA ROAD) OFF-RAMP, LEFT INTO M21, INTO SEA COW LAKE ROAD, RIGHT INTO NORTH COAST ROAD, INTO SOLDIER'S WAY AND PROCEED TO SOLDIER'S WAY TAXI RANK, OR RIGHT INTO LEOPOLD STREET, RIGHT INTO

WARWICK AVENUE, INTO CENTENARY ROAD AND PROCEED TO CENTENARY ROAD TAXI RANK.

		<b>transport</b> Department: Transport <b>Province of KwaZulu-Nata</b>	I	<b>GAZETTE</b> LGKZNG71-2018-JAN REGION: ALL
12.20	CONGO T FROM TH CIRCLE, 1 PROCEEL TURN LEF (R12), INT (RIGHT IN PROCEEL ALTERNA UMGENI F INTO BAY SOLDIER' SOLDIER' SOLDIER' LEFT INTO TO CENTI LEFT INTO TO CENTI	TURNING RIGHT INTO M27, D TO CONGO AND RETURN T INTO MR93, ALONG MR9 O UMGENI ROAD,-(INTO S ITO LEOPOLD STREET, RIC D TO CENTENARY ROAD T TIVELY ROAD,-(LEFT INTO ARGYLE TERRACE, RIGHT INTO S S WAY, RIGHT INTO QUEE S WAY, RIGHT INTO QUEE O LEOPOLD STREET, RIGH ENARY ROAD TAXI RANK. D LEOPOLD SREET, RIGHT ENARY ROAD TAXI RANK.	STHEBHENI TAXI RANK ON M25/MR93, A ALONG M27, TURNING RIGHT INTO UN- I ALONG THE SAME ROUTE TURNING LE 93, INTO KWAMASHU HIGHWAY (M25), IN OLDIER'S WAY AND PROCEED TO SOLD GHT INTO WARWICK AVENUE, INTO CEN	NAMED ROAD AND EFT INTO M27, ALONG M27, ITO NORTH COAST ROAD NER'S WAY TAXI RANK), OR ITENARY ROAD, AND NTO POINT ROAD, RIGHT E ROAD, LEFT INTO AND PROCEED TO INTO RUSSEL STREET, ENARY ROAD AND PROCEED EET, INTO RUSSEL STREET, NARY ROAD AND PROCEED NTO WARWICK AVENUE,
12.21		ANDA TO POINTS WITHIN F NG UP OR SETTING DOWN	ROVINCE OF KZN ONLY, OF PASSENGERS EN ROUTE	
12.22	TURNING	RIGHT INTO M27, AND PR 93, ALONG MR93, INTO KW O INANDA ROAD (M21) OFF	N MR25/MR93, ALONG MR93, AROUND T OCEED TO AMATIKWE(SS), AND RETUR AMASHU HIGHWAY(M25), ALONG M25, R F-RAMP, LEFT INT INTO INANDA ROAD, A NORTH COAST ROAD, INTO UMGENI RC	N ALONG M27, TURN LEFT RIGHT INTO N2, ALONG N2, ALONG INANDA ROAD, INTO
12.23	FROM KW	AMASHU TO JOHANNESB	URG DIRECT RETURN	

		<b>transport</b> Department: Transport <b>Province of KwaZulu-Natal</b>		<b>GAZETTE</b> LGKZNG71-2018-JAN REGION: ALL		
1)	Application N	umber: APP0095386	2)	Gazette Number: LGKZNG71-2018-JAN		
3)	Applicant: TM ID NO. 830827 Association: I		4)	Applicant Address: C 379 NEWTOWN KWA-MASHU KWAZULUNATAL 4310		
5)	Existing Licer ID NO. NOT AI	ICE Holder: NOT APPLICABLE PPLICABLE	6)	Existing Licence Holder Address: NOT APPLICABLE		
7)	Type of applic	ation: NEW OPERATING LICENCE	8)	Operating Licence Number: NOTAVAILABLE		
9)	Vehicle Type:		10)	1 X 15 (SEATED) + 0 (STANDING)		
11)		-				
12.1	FROM DUF	RBAN TO EASTLONDON DIRECT RETURI	N			
12.2	FROM DUF	RBAN TO EAST LONDON DIRECT RETUR	N			
12.3	from inanda	a ( DURBAN) TO JOHANNESBURG				
12.4	FROM INA	NDA ( DURBAN ) TO JOHANNESBURG				
12.5	RETURN R	OUTES: DURBAN TO INANDA (EMTSHEE	3HENI T	AXI RANK)		
	PROCEED FORWARD OR 3.2. RIGHT ALONG TH	<ul> <li>UMGENI ROAD (R102) INTO NORTH COAST ROAD, INTO KWAMASHU HIGHWAY (M25), INTO MR93 AND PROCEED TO EMTSHEBHENI TAXI RANK AND TO ANY OF THE STARTING POINTS MENTIONED IN THE FORWARD JOURNEY.</li> <li>OR</li> <li>3.2. RIGHT INTO FIELD STREET, LEFT INTO LEOPOLD STREET, INTO CANNONGATE ROAD INTO THE N3 ALONG THE N3 (WEST BOUND ), INTO THE N2, ALONG THE N2, LEFT INTO KWAMASHU HIGHWAY (M25), ALONG THE M25AND PROCEED AS IN (1.4.) ABOVE IN REVERSE TO THE STARTING POINT.</li> </ul>				
12.6	FROM CEN	ITENARY ROAD TAXI RANK.				
	ROAD, INT EMTSHEBI	O NORTH COAST ROAD, INTO KWAMAS	HU HIG	EFT INTO ALBERT STREET INTO UMGENI HWAY (M25) INTO M93, PROCEED TO G POINTS MENTIONED ON THE FORWARD		
	OR					
	ROAD, INT	O THE N3 ALONG THE N3 (WEST BOUNI U HIGHWAY (M25), ALONG THE M25 ANI	D), ÎNTC	HT INTO LEOPOLD STREET, INTO CANONGATE O THE N2 ALONG THE N2, LEFT INTO CEED A IN (1.5) ABOVE IN REVERSE TO THE		
12.7	THE MR93			N:VIA NORTH COAST ROAD:INTO MR93,ALONG 5,INTO NORTH COAST ROAD, INTO UMGENI		
12.8		IENI TO DURBAN VIA EKUKHANYENI.				
	FROM EMT CIRCLE, PI RETURN A ALONG M2 LEFT INTO	ROCEED AND TURNING RIGHT INTO M2 LONG M27, TURNING LEFT INTO MR93, 5, RIGHT INTO N2, ALONG THE N2, TURI INANDA ROAD, INTO SEA COW LAKE R	7, ALÓN ALONG NING LI OAD, R	DNM25/MR93, ALONG MR93, AROUND THA NG M27 AND PROCEED INTO EKUKHANYENI, MR93, INTO KWAMASHU HIGHWAY(M25), EFT AT THE OFF-RAMP TO M21(INANDA ROAD), IGHT INTO NORTH COAST ROAD, INTO DW, PICKING UP AND DROPPING OFF EN		

		transport Department:		GAZETTE
- THE SECOND		Transport Province of KwaZulu-Natal		REGION: ALL
12.9	NYONI TH	WELENYE TO DURBAN		
	ALONG M RETURN HIGHWAY INANDA F	27, PASSING HLOLOHOLO A TO M27, ALONG M27, LEFT II ′(M25), ALONG M25, RIGHT II ROAD, ALONG INANDA ROAD	MR25/MR93, AROUND THE CIRCLE, TU ND PROCEED ALONG ALONG ROAD T( NTO MR93, ALONG MR93, INTO MR936, NTO THE N2, LEFT INTO INANDA ROAD I, INTO SEA COW LAKE ROAD, RIGHT IN AS PER (1.4) OR (1.5) BELOW.	O NYONI THWELENYE, AND INTO KWAMASHU (M21) OFF-RAMP, LEFT INTO
12.10	EMSTHEE	HENI TO DURBAN VIA EMAC	CHOBENI (INANDA) / GWALA'S HOUSE	
	CIRCLE, F (D138), AL	PROCEED STRAIGHT PASSIN	THABHENI TAXI RANK ON M25/MR93, A NG INANDA POLICE STATION, ALONG N WAY, TURNING LEFT INTO DALMENY I	IEWLANDS EXPRESS WAY
	RETURN.			
	NEWLANI INTO MRS N2,LEFT I ROAD, RI OFF-RAM	DS EXPRESS WAY TO GWAL 03, ALONG MR93, INTO KWAN NTO M25 OFF-RAMP, (LEFT   GHT INTO NORTH COAST RO	LEFT INTO NEWLANDS EXPRESS WAY, A'S HOUSE AND RETURN ALONG NEW MASHU HIGHWAY (M25), ALONG M25, F INTO M21 (INANDA ROAD), ALONG M21 DAD, RIGHT INTO NORTH COAST ROAD IGENI ROAD) INTO UMGENI ROAD (R10	LANDS EXPRESS WAY, RIGHT INTO N2, ALONG , INTO SEA COW LAKE O OR PROCEED ALONG THE
12.11	NGONGC	WENI TO DURBAN		
	INTO NEV CONTINU ALONG TI TURN LEF CONTINU	VLANDA EXPRESS WAY (P13 E ALONG THE ROADP138, TI HE ROAD TURNING RIGHT IN FT NEAR THE OLD POST OFF E PASSING VUSUKUKHANY O UNTIL THE T-JUNCTION WI	ENI ON M25/MR93, ALONG MR93 PASS 88), ALONG P138, TURING RIGHT AFTEF JRNING RIGHT AFTER PASSING EMAS NTO OLD MACHOBENI ROAD, ALONG O FICE BUILDING AND CONTINUE PASSIN A PRIMARY SCHOOL. AT THE T-JUNCTI TH M27 AND PROCEED TO EMTSHEBH	R PASSING EMASTEBHENI, TEBHISINI, CONTINUE LD MACHOBENI ROAD, IG ZIMELENI STORE ON WITH M27 AND
12.12	NAMIBIA FROM TH CIRCLE, F TURNING NAMIBIA, NEWLANI KWAMASI CONTINU	PROCEED STRAIGHT PASSIN INTO F16 TREE ROAD, ALON CONTINUE ALONG AN UN-N. DS EXPRESS WAY, ALONG N HU HIGHWAY (M25), ALONG E ALONG THE OFF-RAMP TO	BIA (INANDA): SHEBHENI TAXI RANK ON M25/MR93, A NG INANDA POLICE STATION, ALONG N NG F16 TREE ROAD, TURNING LEFT IN AMED ROAD, TURN RIGHT INTO F16 TF IEWLANDS EXPRESS WAY, INTO MR93 M25, TURN RIGHT INTO N2, ALONG N2 O THE INTERSECTION WITH M19 (UMGE IMGENI ROAD AND CONTINUE AS PER	IEWLANDS EXPRESS WAY, TO AN UN-NAMED ROAD TO REE ROAD, RIGHT INTO , ALONG MR93, INTO , LEFT INTO M21 OFF-RAMP, ENI ROAD), LEFT INTO M19,
12.13	INANDA ( M25/MR93 PASSING ALONG BI BHEKUZL JUST BEF DRIVE, TL	GLEBE/ NAMIBIA/ MASTEBHI 3, ALONG THE M25, PASSING INANDA POLICE STATION-(I HEKUZULU DRIVE, TURN LEI JLU DRIVE OR TURNING LEF ORE ETHEMBENI BUTCHER	NI/ NONHLANHLA'S PLACE FROM EMTS THE TRAFFIC CIRCLE, INTO NEWLAN NTO EMASTEBHISINI OR TURN LEFT IN FT INTO A ROAD LEADING TO NAMIBIA T INTO ITHENDE DRIVE PASSING THE Y, ALONG THIS ROAD UNTIL THE T-JUN DRIVE, RIGHT INTO P138 AND PROCE	SHEBHENI TAXI RANK ON DS EXPRESS WAY (P138), ITO BHEKUZULU DRIVE, AND RETURN TURNING TO FIRST LEFT, TURNING LEFT NCTION WITH BHEKUZULU
12.14	INTO KWA OFF-RAM UMHLANO	AMASHU HIGHWAY (M25), AL P TO THE M41, RIGHT INTO GA ROCKS DRIVE, LEFT INTO	IS :FROM EMTSHEBHENI TAXI RANK OI ONG THE M25, LEFT INTO THE N2, ALC THE M41, ALONG THE M41, LEFT INTO O UMHLANGA ROCKS DRIVE, INTO LIGH XI RANK ON TANAGER WAY.	ONG THE N2, LEFT INTO AN AN OFF-RAMP TO



transport Department:



**REGION: ALL** 

12.15 FROM ANY OF THE ABOVE ROUTES IN 1 TO DURBAN: VIA SPHAGHETTI JUNCTION. INTO MR93, ALONG MR93, INTO KWAMASHU HIGHWAY (M25), ALONG M25 TURN RIGHT INTO THE N2, ALONG THE N2, LEFT INTO THE N3 ON RAMP, ALONG THE N3, INTO OLD DUTCH ROAD ? (LEFT INTO CENTENARY ROAD AND PROCEED TO CENTENARY ROAD TAXI RANK) OR (INTO ALICE STREET, RIGHT INTO SOLDIERS WAY AND PROCEED TO SOLDIERS WAY TAXI RANK AND RETURN AS FOLLOWS: **RETURN ROUTES:** 4.1. FROM CENTENARY ROAD TAXI RANK RETURN TO WESTERN FREEWAY, M3 AND RETURN TO STARTING POINT ALONG THE SAME ROUTE IN REVERSE. 4.2. FROM SOLDIERS WAY TAXI RANK INTO PINE STREET AND PROCEED TO THE WESTERN FREEWAY (N3) AND RETURN TO THE STARTING POINT AS IN 4.1 5. FROM ANY OF THE ABOVE STARTING POINTS TO DURBAN : VIA NORTH COAST ROAD: INTO MR93, ALONG THE MR93, INTO KWAMASHU HIGHWAY (M25), ALONG M25, INTO NORTH COAST ROAD, INTO UMGENI ROAD AND CONTINUE AS PER(1.4) OR (1.5) ABOVE. 12.16 FROM EMTSHEBHENI TAXI RANK ON M25/MR93, ALONG MR93, INTO KWAMASHU HIGHWAY (M25), ALONG THE M25, LEFT INTO THE N2, ALONG THE N2, LEFT INTO AN OFF-RAMP TO THE M41, RIGHT INTO THE M41, ALONG THE M41, LEFT INTO AN OFF-RAMP TO UMHLANGA ROCKS DRIVE, LEFT INTO UMHLANGA ROCKS DRIVE, INTO LIGHTHOUSE ROAD, LEFT INTO TANAGER WAY TO THE APPROVED TAXI RANK IN TANAGER WAY. RETURN ROUTE: UMHLANGA ROCKS TO EMTSHEBHENI FROM AN APPROVED TAXI RANK IN TANAGER WAY, ALONG TANAGER WAY, RIGHT INTO LAGOON DRIVE, RIGHT INTO LIGHTHOUSE ROAD, INTO UMHLANGA ROCKS DRIVE, ALTERNATE 1 RIGHT INTO THE ON-RAMP TO THE M41. ALONG THE M41. LEFT INTO THE N2. ALONG THE N2. LEFT INTO THE OFF-RAMP TO KWAMASHU HIGHWAY (M25), RIGHT INTO KWAMASHU HIGHWAY, ALONG M25, INTO MR93, AND PROCEED TO EMTSHEBHENI TAXI RANK ON M25/MR93. AI TERNATE 2 UMHLANGA ROCKS DRIVE, RIGHT INTO BLACKBURN ROAD, RIGHT INTO NORTH COAST ROAD, INTO KWAMASHU HIGHWAY (M25), ALONG THE M25, INTO MR93 AND PROCEED TO EMTSHEBHENI TAXI RANK ON M25/MR93. RESTRICTION NO SETTING DOWN OF PASSENGERS ON UMHLANGA ROCKS DRIVE AND BLACKBURN ROAD ON RETURN LEG, PASSENGERS TO BE DROPPED OFF ONLY ON FORWARD LEG. PUTCO DEPORT TO DURBAN VIA MSHAYAZAFE: FROM EMTSHEBHENI TAXI RANK ON M25/MR93. 12.17 ALONG M25, TURN RIGHT INTO KWAMSHAYAZAFE (OLD CASSIM STORE), PROCEED ALONG THAT ROAD, TURNING RIGHT BEFORE DEPART, PROCEED ALONG THE NARROW ROAD AND RETURN TURNING RIGHT INTO M25 AND PROCEED AS IN (1.4) OR (1.5) ABOVE. PUTCO DEPORT/SPORTS GROUND/SAWOTIFROM: EMTSHEBHENI TAXI RANK ON M25/MR93, ALONG 12.18 M25, PASSING SHEMBE MEMEORIAL/KWAMAWULA, TURN LEFT INTO A ROAD OPPOSITE THE ROAD LEADING TO THE OLD PUTCO DEPORT, ALONG THIS ROAD TURNING LEFT JUST AFTER THE SPORTS GROUND, CONTINEU PASSING KWASAWOTI, AT THE T-JUNCTION TURN RIGHT PROCEEDING UNTIL THE T-JUNCTION WHICH BECOMES WESTHAM DRIVE, TURN RIGHT PASSING THE SPORTS GROUND, TURN LEFT INTO M25. 12.19 1.4 MTSHEBHENI TO DURBAN VIA NGOQOKAZI. NGOQOKAZI TO DURBAN. FROM THE STARTING POINT AT EMTSHEBHENI TAXI RANK ON MR25/MR93, ALONG MR93 AROUND THE CIRCLE, TURNING RIGHT INTO M27, ALONG M27, LEFT INTO MR93/M25, ALONG M25, INTO KWA-MASHU HIGHWAY (M25), TURN RIGHT INTO N2, ALONG THE N2, TURN LEFT INTO THE M21 (INANDA ROAD) OFF-RAMP, LEFT INTO M21, INTO SEA COW LAKE ROAD, RIGHT INTO NORTH COAST ROAD, INTO SOLDIER'S WAY AND PROCEED TO SOLDIER'S WAY TAXI RANK, OR RIGHT INTO LEOPOLD STREET, RIGHT INTO

WARWICK AVENUE, INTO CENTENARY ROAD AND PROCEED TO CENTENARY ROAD TAXI RANK.

		<b>transport</b> Department: Transport Province of KwaZulu-Nata	1	GAZETTE LGKZNG71-2018-JAN REGION: ALL
12.20	CONGO T FROM TH CIRCLE, 1 PROCEEL TURN LEF (R12), INT (RIGHT IN PROCEEL ALTERNA UMGENI F INTO BAY SOLDIER' SOLDIER' SOLDIER' TO CENTI LEFT INTO TO CENTI	TURNING RIGHT INTO M27 TO CONGO AND RETURN T INTO MR93, ALONG MR O UMGENI ROAD,-(INTO S ITO LEOPOLD STREET, RIG O TO CENTENARY ROAD T TIVELY ROAD,-(LEFT INTO ARGYLI TERRACE, RIGHT INTO S S WAY, RIGHT INTO QUEE S WAY TAXI RANK).SOLDII D LEOPOLD STREET, RIGH ENARY ROAD TAXI RANK. D LEOPOLD SREET, RIGHT ENARY ROAD TAXI RANK.	STHEBHENI TAXI RANK ON M25/MR93, A , ALONG M27, TURNING RIGHT INTO UN-I NALONG THE SAME ROUTE TURNING LE 93, INTO KWAMASHU HIGHWAY (M25), IN OLDIER'S WAY AND PROCEED TO SOLDI GHT INTO WARWICK AVENUE, INTO CEN	NAMED ROAD AND FT INTO M27, ALONG M27, TO NORTH COAST ROAD ER'S WAY TAXI RANK), OR TENARY ROAD, AND NTO POINT ROAD, RIGHT E ROAD, LEFT INTO ND PROCEED TO INTO RUSSEL STREET, NARY ROAD AND PROCEED ET, INTO RUSSEL STREET, IARY ROAD AND PROCEED ITO WARWICK AVENUE,
12.21		ANDA TO POINTS WITHIN F NG UP OR SETTING DOWN	PROVINCE OF KZN ONLY, I OF PASSENGERS EN ROUTE	
12.22	TURNING	RIGHT INTO M27, AND PR 93, ALONG MR93, INTO KW O INANDA ROAD (M21) OFF	N MR25/MR93, ALONG MR93, AROUND TH OCEED TO AMATIKWE(SS), AND RETURN AMASHU HIGHWAY(M25), ALONG M25, RI F-RAMP, LEFT INT INTO INANDA ROAD, A NORTH COAST ROAD, INTO UMGENI RO	N ALONG M27, TURN LEFT IGHT INTO N2, ALONG N2, LONG INANDA ROAD, INTO
12.23	FROM KW	AMASHU TO JOHANNESB	URG DIRECT RETURN	

			transport Department:			GAZETTE LGKZNG71-2018-JAN
4	CALSES OF CAL		Transport Province of KwaZulu-Natal			REGION: ALL
1)	Ар	plication N	lumber: APP0095418	2)	Gazette Number: LGP	(ZNG71-2018-JAN
3)	ΙD	NO. 81031	MAGAGULA 55913084 CHESTERVILLE WESTVILLE TA	4)	Applicant Address: 985 ROAD 18 MVELASE ROAD CHESTERVILLE KWA ZULU NATAL	
					4091	
5)			nce Holder: NOT APPLICABLE APPLICABLE	6)	Existing Licence Holder Address: NOT APPLICABLE	
7)	Ту	pe of appli	cation: NEW OPERATING LICENCE	8)	Operating Licence N	umber: NOTAVAILABLE
9)	Ve	hicle Type	: MINIBUS	10)	1 X 14 (SEATED) + 0	(STANDING)
11)	Re	gion: DUR	BAN CENTRAL			
12.1		FROM DU	RBAN TO JOHANNESBURG DIRECT RETUR	RN		
12.2		FORM DU	RBAN TO JOHANNESBURG DIRECT RETU	RN		
12.3		FROM UM	ILAZI (DURBAN ) TO PHONGOLO			
12.4		FROM DU	RBAN TO FREE STATE DIRECT AND RETU	RN		
12.5		FROM DU	RBAN TO PRETORIA DIRECT RETURN			
12.6		from chers	terville to port edward			
12.7	1	FROM CH RANK).	ESTERVILLE TOWNSHIP, CHESTERVILLE I	EXTEN	ISION 1&2 TO DURBAI	N (TOMATOHALL TAXI
INWARD ROUTE: FROM CHESTERVILLE, CHESTERVILLE EXTENSION 2, TURN INTO INGWENYA R INTO DENIS SHEPSTONE ROAD, INTO CHESTERVILLE EXTENSION 1, RETURN ALONG DENI SHE ROAD, TURN RIGHT INTO BOOTH ROAD, LEFT TO BELLAIR ROAD RIGHT INTO UMBILO RIGHT IN FRANCOIS ROAD, TURN LEFT INTO UMBILO ROAD, TURN RIGHT INTO BEREA ROAD (LEFT INTO WARWICK AVENUE, RIGHT INTO ALICE STREET, RIGHT INTO SOLDIERS' WAY, RIGHT INTO PINE STREET) OR{ LEFT INTO WEST STREET, TURN LEFT INTO ALIWAL STREET, TURN LEFT INTO STREET) TURN RIGHT INTO RUSSELL STREET, TURN LEFT INTO LEOPOLD STREET, LEFT INTO MARKET ROAD RIGHT INTO SERVICE ROAD BEHIND THE ENGLISH MARKET, TO TOMATO HALL T RANK AND RETURN AS FOLLOWS.			ALONG DENI SHEPTONE JMBILO RIGHT INTO COAD (LEFT INTO RIGHT INTO PINE RN LEFT INTO PINE REET, LEFT INTO			
		RETURN.				
		INTO SYD BOOTH R ALONG DI	ARWICK AVENUE (TOMATO HALL TAXI RAN NEY ROAD, TURN RIGHT INTO FRANCOIS OAD, TURN LEFT INTO DENIS SHEPSTONE ENIS SHEPSTONE ROAD, INTO NGWENYA WILLE EXTENSION 2 AND PROCEED TO CH	RÓAD E INTC ROAD	), LEFT INTO BELLAIR OCHESTERVILLE EXTE ), TURN LEFT INTO A F	ROAD RIGHT INTO ENSION AND RETURN
		NB: NO PA	ASSENGERS TO BE PICKED ALONG WEST	STRE	ET.	

		<b>transport</b> Department: Transport		GAZETTE LGKZNG71-2018-JAN
- Lindson	ME SAUR	Province of KwaZulu-Nata	I	REGION: ALL
12.8	FROM DL	IRBAN TO WESTVILLE PRIS	SON.	
	CANONG	ATE ROAD INTO THE WEST	ITY AVENUE TAXI RANK INTO WARWICK ERN FREEWAY (N3), LEFT INTO AN OFF- IN LEADING TO THE WESTVILLE PRISON	RAMP INTO SPINE ROAD
	RETURN			
	(N3)EAST ROAD BE	BOUND, INTO OLD DUTCH	NE ROAD LEFT INTO ON RAMP INTO THE ROAD, RIGHT INTO MARKET ROAD, RIGH ET, RIGHT INTO AGAIN INTO SERVICE RC	HT INTO SERVICE STATION
	IN TERM ASSOCIA ROUTE A 2.1 THE F RECOM 2.2 THAT CENTR ASSOC	TION WHO ARE PERMITTEI S AT20/11/2003 ARE AMENI ROUTE TO BE USED IS THA MENDATION OF ETHEKWI NO PICKING UP OR DROPF E OR ON SPINE ROAD,IS P	T AS GIVEN AS PER THE NI MUNICIPALITY AND PING AT THE PAVILLION SHOPPING ERMITTED UNTIL SUCH TIME AS THE RANK ON THE PAVILLION PROPERTY	LE WESTVILLE TAXI /WESTVILLE PRISON
	RANK. 3. THAT WHEN AS REC	THIS DECISION IS REVIEWA	ES THE UNIVERSITY AVENUE TAXI ABLE BY THE BOARD AT THE STAGE LITY HAS MADE RECOMMENDATIONS AF /EHICLES NEEDED TO SATIFY THE UTE.	RE
12.9	3 B: FRO	M CHESTERVILLE EXTENS	ION 1, 2 & 3 TO INKOSI ALBERT LUTHULI	(CATO MANOR) HOSPITAL.
	CHESTER CHESTER RIGHT IN	RVILLE EXTENSION 2 INTO RVILLE EXTENSION 1, RETU	RVILLE EXTENSION 3 INTO CHESTERVILL NGWENYA ROAD , INTO DENNIS SHEPST IRN ALONG DENNIS SHEPSTONE, TURN NK ON BELLAIR ROAD OPPOSITE INKOS	TONE ROAD, INTO RIGHT INTO BOOTH ROAD,
	RETURN			
	HOSPITA ROAD IN ROAD, LE	L, RIGHT INTO BELLAIR RO FO CHESTERVILLE EXTENS	ROAD OPPOSITE INKOSI ALBERT LUTHU AD, LEFT INTO BOOTH ROAD, LEFT INTO SION RETURN ALONG DENNIS SHEPSTOI O CHESTERVILLE EXTENSION 2 INTO CH ION 3 TAXI RANK.	DENNIS SHEPSTONE NE ROAD INTO NGWENYA
12.10	CHECKER	RS CENTRE IN JOYHURST S	STREET IN CHATSWORTH, TO DURBAN:	
	INTO CHA HIGHWAY UNTIL TH MOORCR LEFT INTO ARENA P RIGHT IN INTO PEL HIGGINSO FREEWAY RIGHT IN STREET, ALFRED,	ATSDENE STREET, RIGHT IN (, RIGHT INTO CROSSMOO E CORNER WITH KLAARWA OSS DRIVE, INTO ARENA F O ROAD 701, RIGHT INTO 7 ARK DRIVE, LEFT INTO CHA TO WOODHURST DRIVE, IN ICAN DRIVE, LEFT INTO HA ON HIGHWAY, INTO GRIMB Y, LEFT INTO MOORE ROAD TO SOLDIERS WAY, RIGHT THEN LEFT INTO PRINCE E	URST STREET, CHATSWORTH, RIGHT IN NTO FLORENCE NIGHTINGALE DRIVE, LE R DRIVE, LEFT INTO MOORCROSS DRIVE ATER DRIVE, AND RETURN ALONG ROAE YARK DRIVE, RIGHT INTO MOORTON DRI 02, RIGHT INTO ROAD 502, LEFT INTO ROAT SWORTH CIRCLE, RIGHT INTO MAIN S ITO COLLIER AVENUE, RIGHT INTO MAIN S VENSIDE DRIVE, RIGHT INTO IMPALA DF YS ROAD, LEFT INTO SOUTH COAST ROA O, RIGHT INTO WARWICK AVENUE, RIGHT INTO PINE STREET RANK NO. 84 OR ALT DWARD STREET INTO RANK 116 AND RE SOUTHERN FREEWAY AND RETURN AL	EFT INTO HIGGINSON E, LEFT INTO ROAD 1124 UP 0 1124, LEFT INTO VE, LEFT INTO ROAD 751, DAD 501, RIGHT INTO TREET, INTO ROAD 301, ISWORTH MAIN ROAD, RIVE, RIGHT INTO AD, RIGHT INTO SOUTHERN T INTO ALICE STREET, IERNATIVELY INTO ALBERT ETURN ALONG PRINCE

	transport         Department:         Transport         Province of KwaZulu-Natal	GAZETTE LGKZNG71-2018-JAN REGION: ALL
12.11	FROM CHESTERVILLE EXTENSION 3 INTO CHESTERVILLE TOWNSHIP, INTO C EXTENSION 2 INTO NGWENYA ROAD, INTO DENNIS SHEPSTONE ROAD, INTO EXTENSION 1 RETURN ALONG DENNIS SHEPSTONE TURN RIGHT INTO BOOT BELLAIR ROAD TAXI RANK ON BELLAIR ROAD OPPOSITE INKOSI ALBERT LUT HOSPITAL.	CHESTERVILLE TH ROAD, RIGHT INTO
	FROM THE TAXI RANK ON BELLAIR ROAD OPPOSITE INKOSI ALBERT LUTHUL HOSPITAL, RIGHT INTO BELLAIR ROAD, LEFT INTO BOOTH ROAD, LEFT INTO ROAD INTO CHESTERVILLE EXTENSION RETURN ALONG DENNIS SHEPSTON ROAD, LEFT INTO ROAD LEADING TO CHESTERVILLE EXTENSION 2 INTO CHI THEN INTO CHESTERVILLE EXTENSION 3 TAXI RANK.	DENNIS SHEPSTONE IE ROAD INTO NGWENYA
12.12	FROM CHESTERVILLE WESTVILLE TAXI RANK WITHIN THE PROVINCE OF KZ OR SETTING DOWN OF PASSENGERS END ROUTE.	N ONLY. NO PICKING UP
12.13	FROM CHERSTERVILLE EXTENSION 2, TURN INTO NGWENYA ROAD, INTO DE INTO CHESTERVILLE EXTENSION1, RETURN ALONG DENNIS SHEPSTONE RO BOOTH ROAD, LEFT INTO BELLAIR ROAD RIGHT INTO UMBILO ROAD RIGHT I TURN LEFT INTO UMBILO ROAD, TURN RIGHT INTO BEREA ROAD (LEFT INTO INTO ALICE STREET, RIGHT INTO SOLDIER WAY, RIGHT INTO PINE STREET. C STREET, TURN LEFT INTO ALIWAL STREET, TURN LEFT INTO PINE STREET}, RUSSELL STREET, TURN LEFT INTO LEOPOLD, LEFT INTO MARKET ROAD, RI BEHIND THE ENGLISH MARKET TO TOMATO HALL TAXI AND RETURN.	AD, TURN RIGHT INTO NTO FRANCOIS ROAD, WARWICK AVENUE RIGHT OR {LEFT INTO WEST FURN RIGHT INTO
	FROM WARWICK AVENUE (TOMATO HALL TAXI RANK) TURN LEFT INTO WES INTO SYDNEY ROAD, TURN RIGHT INTO FRANCOIS ROAD, LEFT INTO BELLAI BOOTH ROAD, TURN LEFT INTO DENNIS SHEPSTONE, INTO CHESTERVILLE E ALONG DENNIS SHEPSTONE, INTO NGWENYA ROAD, TURN LEFT INTO A ROA CHESTERVILLE EXTENSION 2 AND PROCEED TO CHESTERVILLE TOWNSHIP.	R ROAD, RIGHT INTO EXTENSION AND RETURN AD LEADING TO
12.14	FROM DURBAN TO DURBAN WESTVILLE UNIVERSITY	
	INWARD JOURNEY: FROM WILLS ROAD TAXI RANK, TURN LEFT INTO WARWICK AVENUE, TURN L ROAD, PROCEED INTO N3 WESTBOUND HIGHWAY, TURN LEFT INTO JAN SMI TURN RIGHT INTO JAN SMUTS HIGHWAY TURN LEFT INTO FORTY FIFTH ROA RESIDENTIAL AREA, RETURN ALONG FORTY FIFTH ROAD, TURN LEFT INTO TURN LEFT INTO LEFT INTO UNIVERSITY ROAD OFF RAMP, TURN RIGHT INTO PROCEED TO THE UNIVERSITY OF DURBAN WESTVILLE CAMPUS. FROM DUF UNIVERSITY CAMPUS TO DURBAN:	JTS HIGHWAY OFF RAMP, D VIA ETHEMBENI JAN SMUTS HIGHWAY, D UNIVERSITY ROAD AND
	OUTWARD JOURNEY: FROM UNIVERSITY OF DURBAN WESTVILLE CAMPUS ALONG UNIVERSITY RC RAMP INTO JAN SMUTS HIGHWAY,TURN RIGHT INTO FORTY FIFTH ROAD VIA RESIDENTIAL AREA,AND RETURN ALONGFORTY FIFTH ROAD,TURN RIGHT IN HIGHWAY,TURN LEFT INTO N3 HIGHWAY ON RAMP, JOIN N3 EASTBOUND HIC ROAD, INTO ALICE STREET,TURN RIGHT INTO SOLDIERS WAY INTO GARDINE INTO COMMERCIAL ROAD, TURN RIGHT INTO WALNUT ROAD, TURN RIGHT IN STREET TAXI RANK, PROCEED ALONG PINE STREET TURN RIGHT INTO RUSS INTO LEOPOLD STREET, TURN RIGHT INTO THE FEEDER ROAD LEADING TO (TOMATO HALL TAXI RANK).	NETHEMBENI ITO JAN SMUTS GHWAY, OLD DUTCH ER STREET, TURN LEFT ITO PINE STREET VIA PINE SELL STREET, TURN LEFT
12.15	FROM CHESTERVILLE TO DURBAN	
	INWARD JOURNEY FROM CHERVILLE EXTENSION 3 TO CHESTERVILLE TOWI ROAD INTO NETLLETON ROAD, INTO WIGGINS ROPAD, TURN RIGHT INTO WI BELLAIR ROAD, INTO JAN SMUTS HIGHWAY, TURN LEFT INTO BRICKFIELD RO TURN LEFT INTO BEREA ROAD NORTH, PROCEED TO OLD DUTCH ROAD, INT INTO MARKET ROAD OR RIGHT INTO A SRVICE ROAD BEHIND ENGLISH MARI TAXI RANK AND RETURN AS FOLLOWS: FROM TOMATO HALL TAXI RANK INTO TURN LEFT INTO CANONGATE ROAD, PROCEED THE WESTERN FREEWAY (N LEFT INTO BRICKFIELD ROAD OFF-RAMP, TURN LEFT INTO BRICKFIELD, TUR HIGHWAY, TURN LEFT INTO BELLAIR ROAD, TURN RIGHT INTO WIGGINS ROA AND PROCEED ALONG MAHLATHI TO CHESTERVILLE TOWNSHIP AND TO CH TAXI RANK.	GGINS ROAD, LEFT INTO DAD, TURN LEFT INTO N3 O ALICE STREET (RIGHT KET) INTO TOMATO HALL O WARWICK AVENUE, I3), WESTBOUND, TURN IN RIGHT INTO JAN SMUTS AD, INTOMAHLATHI ROAD



transport

Department: Transport **Province of KwaZulu-Natal** 



12.16 GENERAL CONDITIONS:1. ON THE INWARD JOURNEY TO TOMATO HALL TAXI RANK NO PASSENGERS MAY BE PICKED UP IN THE CBD AND ON THE RETURN JOURNEY NO PASSENGERS MAY BE SET DOWN IN THE CBD (TAKE CBD BEING BEREA STREET, ALICE STREET, SOLDIERS WAY, PINE STREET, WEST STREET, ALIWAL STREET, RUSSEL STREET, LEOPOLD STREET, SYDNEY ROAD, UMBILO ROAD PRAUCOIS AND LIKE) 2. PICKING UP OF PASSENGERS EN ROUTE IS SUBJECT TO AGREEMENT WITH AFFECTED TAXI ASSOCIATION AS CONTEMPLATED BY SECTION 88(2) (6) OF ACT 22 OF 2000.3. ON FORWARD JOURNEY NO PASSENGERS MAY BE PICKED UP ALONG WIGGINS ROAD FROM THE CORNER OF WIGGINS AND NEW DUNBAR ROADS (EGGUMENI) UNTIL REACHING BELLAIR ROAD AND ON THE RETURN JOURNEY NO PASSENGERS MAY BE SET DOWN ON THE SAME STRECH OFROAD. 4. PASSENGERS MAY ONLY BE PICKED OR SET DOWN AT DESIGNATED TAXI STOPS OR TAXI RANK AND BUS RANK OR BUS STOPS MAY NOT BE USED. 5. ENTRY OR RANKING ON PRIVATE PROPERTY IS NOT PERMITTED WITHOUT WRITTEN PERMISSION OF THE LANDLORD, A COPY OF WHICH MUST BE SUPPLIED TO THE BOARD. 6. WITHOUT HAVING ENTERED INTO AN AGREEMENT WITH OTHER OPERATORS ON A COMMON ROUTE, AS CONTEMPLATED BY SECTION 88(2) (B) OF ACT 22 OF 2000, THE PICKING UP OR SETTING DOWN OF PASSENGERS ON SUCH ROUTE IS NOT PERMITTED. A COPY OF SUCH AGREEMENT MUST BE SUPPLIED TO THE BOARD. 7. AT RANKS, WHETHER ON STREET OR OFF STREET, ONLY THE TAXIS THAT CAN BE ACCOMODATED IN THE DEMARCATED AREA MAY OCCUPY THE RANK, EXCESS VEHICLES MUST HOLD ELSEWHERE AT DESIGNATED HOLDING AREAS. 8. RANK PERMITS OR LETTERS OF AUTHORITY MUST BE PRODUCED INRESPECT OF ALL RANKS IN MUNICIPAL AREAS, IN PARTICULAR MAJORTOWNS AND CITIES AND IN PARTICULAR INTER-PROVINCIAL DESTINATIONS. 9. THE ALLOCATION OF ANY ROUTE OR PORTION OF A ROUTE IS SUBJECT TO THE CONDITION THAT IT HAS BEEN APPROVED AND ALLOCATED IN GOOD FAITH AND THAT SUCH ROUTE WILL BE INVALID SHOULD IT TRANSPIRE THAT THE ROUTE OR PORTION THERE OF WILL, OR HAS CAUSED CONFLICT DUE TO IT HAVING BEEN APPROVED BASED ON INCORRECT OR FALSE INFORMATION SUPPLIED TO THE BOARD OR AS ARESULT OF AN ERROR. IN SUCH INSTANCE THE OPERATING LICENCE MUST BE RETURNED TO THE BOARD FOR CORRECTION.10. THE VEHICLE MUST BE COVERED BY MOTOR VEHICLE INSURANCE ASWELL AS PERSONAL LIABILITY INSURANCE CHESTERVILLE TO PINETOWN. 12.17 FROM CHESTERVILLE RANK RIGHT INTO SPINE ROAD LEFT INTO N3, LEFT INTO M13, RIGHT EDEN ROAD, RIGHT STAPLETON ROAD, LEFT TO OLD MAIN ROAD, LEFT TO MOODIE STREET, RIGHT TO HILL STREET TAXI RANK AND RETURN. 12.18 CHESTERVILLE RANK TO WESTVILLE VARSITY COLLEGE. FROM CHESTERVILLE RANK TO WARWICK AVENUE TO CANNONGATE ROAD TO N3 TURN TO ST JAMES AVENUE, TURN LEFT TO LINK ROAD TO VARSITY COLLEGE. RETURN ROUTE: FROM LINK ROAD TURN RIGHT TO ST JAMES AVENUE TO N3 TO OLD DUTCH ROAD. RIGHT TO MARKET ROAD TO SERVICES ROAD TO CHESTERVILLE RANK. 12.19 DURBAN TO DURBAN WESTVILLE UNIVERSITY INWARD JOURNEY. FROM WILLS ROAD TAXI RANK, TURN LEFT TO WARWICK AVENUE, TURN LEFT TO CANNONGATE ROAD PROCEED TO N3 WESTBOUND HIGHWAY, TURN LEFT TO JAN SMUTS HIGHWAY OFF-RAMP, TURN RIGHT INTO JAN SMUTS HIGHWAY, TURN LEFT TO FORT FIFTH ROAD VIA ETHEMBENI RESIDENTIAL AREA, RETURN ALONG FORTY FIFTH ROAD, TURN LEFT INTO JAN SMUTS HIGHWAY, TURN LEFT INTO UNIVERSITY ROAD OFF-RAMP, TURN RIGHT INTO UNIVERSITY ROAD AND PROCEED TO THE UNIVERSITY OF DURBAN WESTVILLE CAMPUS. OUTARD JOURNEY: FROM THE UNIVERSITY OF DURBAN WESTVILLE CA, PUS ALONG UNIVERISTY ROAD, TURN LEFT AND ON RAMP INTO JAN SMUTS HIGHWAY, TURN RIGHT INTO FORTY FIFTH ROAD VIA ETHEMBENI RESIDENTIAL AREA AND RETURN ALONG FORTY FIFTH ROAD, TURN RIGHT INTO JAN SMUTS HIGHWAY, TURN LEFT INTO N3 HIGHWAY ON RAMP, JOIN N3 EASTBOUND HIGHWAY, OLD DUTCH ROAD, INTO ALICE STREET, TURN RIGHT INTO OLD SOLDIERS WAY INTO GARDINER STREET, TURN LEFT INTO COMMERCIAL ROAD, TURN RIGHT INTO WALNUT ROAD, TURN RIGHT INTO PINE STREET VIA PINE STREET TAXI RANK PROCEED ALONG PINE STREET, TURN RIGHT INTO RUSSEL STREET, TURN LEFT INTO LEOPOLD STREET, TURN RIGHT INTO FEEDER ROAD LEADING INTO WARWICK AVENUE (TOMATO HALL TAXI RANK)



transport

Province of KwaZulu-Natal

WESTWOOD SHOPPING CENTRE AND RETURN.

Transport

## GAZETTE LGKZNG71-2018-JAN

**REGION: ALL** 

12.20 PAVILION TO PINETOWN.

FROM PAVILION RANK INTO SPINE ROAD TURN LEFT INTO N3, LEFT M13 RIGHT TO EDEN ROAD, RIGHT<br/>TO STAPLETON ROAD, LEFT TO OLD MAIN ROAD, LEFT TO MOODIE STREET, RIGHT TO HILL STREETND<br/>LEFT INTO HILL STREET TAXI RANK AND RETURN.12.21DURBAN TO WESTVILLE WESTWOOD CENTRE.FROM WARWICH AVENUE (TOMATO HALL) TAXI RANK TURN RIGHT INTO WARWICK AVENUE, TURN<br/>LEFT INTO CANNONGATE ROAD, PROCEED TO N3, TURN LEFT TO JAN SMUTS HIGHWAY OFF-RAMP,<br/>TURN RIGHT INTO JAN SMUTS HIGHWAY PROCEED TO M13 AND TURN LEFT INTO ESSEX TERRACE,

RIGHT INTO UNIVERSITY ROAD AND TURN RIGHT INTO MOTT RAMDALE ROAD AND PROCEED ITO NEW

This gazette is also available free online at www.gpwonline.co.za

		<b>transport</b> Department: Transport Province of KwaZulu-Natal		GAZETTE LGKZNG71-2018-JAN REGION: ALL		
1)	Application N	lumber: APP0095437	2)	Gazette Number: LGKZNG71-2018-JAN		
3)	ID NO. 2017/3	RANSPORTATION (PTY) LTD MANAH 339486/07 NOT AVAILABLE	4)	Applicant Address: 2202 ROBIN ROAD HOWICK 3290		
5)	Existing Lice ID NO. NOT A	nce Holder: NOT APPLICABLE APPLICABLE	6)	Existing Licence Holder Address: NOT APPLICABLE		
7)	Type of appli	cation: NEW OPERATING LICENCE	8)	Operating Licence Number: NOTAVAILABLE		
9)	Vehicle Type	: METERED TAXI	10)	1 X 0-8 (SEATED) + 0 (STANDING)		
11)	Region: UMO	SUNGUNDLOVU				
12.1	FROM 220					

		<b>transport</b> Department: Transport Province of KwaZulu-Natal			GAZETTE LGKZNG71-2018-JAN REGION: ALL
4)	Application		2)	Cozotto Number 1 0	
1)		Number: APP0095438	2)	Gazette Number: LG	λΖΙΝG71-2018-JAN
3)	Applicant: T ID NO. 61110 Association:		4)	Applicant Address: PO BOX 1670 EZAKHENI, LADYSMI KWAZULU NATAL	ТН
5)	Existing Lice	ence Holder: NOT APPLICABLE APPLICABLE	6)	3381 <b>Existing Licence Hol</b> NOT APPLICABLE	der Address:
7)	Type of appl	ication: NEW OPERATING LICENCE	8)	Operating Licence N	umber: LKNKZN0120319
9)	Vehicle Type	: MINIBUS TAXI	10)	1 X 9-16 (SEATED) +	0 (STANDING)
11)	Region: UTH	UKELA			
12.1	1. UITVA	L TO LADYSMITH:			
12.2	MAHWEN SCHOOL, HELPMEP ROAD , JO RANK (DF ALTERNA FROM UI TURN LEI TURN LEI WAAIHOE TO CRAW TO LYLLE	IVAL TAXI RANK, ESAMBANENI P361, DOU FT TO HELPMEKAAR ROAD, SGWEJE SECO FT TO SOMSHOEK, SPANDITHON, BACK TO EK NOQHAZA, FITTY PARK, BACK TO HELPI /SHAW STREET TO LYLLE STREET AND TU E STREET TO ILLINGS ROAD TACXI RANK A	FT TC T TO S NOQ ET, TC ROAL GLAS DNDAI D HEL MEKA IRN TO	) HELPMEKAAR RÓAD SOMSHOEK VAALKOP, HAZA, FITTY PARK, B/ ) LYLLE STREET TURN TAXI RANK AND RET MAWENI HIGH SCHOO RY SCHOOL BACK TO PMEKAAR ROAD, TO E AR ROAD, STEDVILLE O PLAZA TAXI RANK (I	, SGWEJE SECONDARY SPANDIKRONI, BACK TO ACK TO HELMEKAAR LEFT TO PLAZA TAXI URN. DL , EZIHLABATHINI, HELPMEKAAR ROAD, KUNUKENI, TO (DROP OFF), STRAIGHT
12.2		ENI TO LADYSMITH:			
	CRAWSH	UVUKENI , TO WAAIHOEK , NOQHAZA, FIT AW STREET TO LYLLE STREET, TURN LEF REET, TO ILLING STREET TAXI RANK AND	т то	PLAZA RANK (DROP C	OFF), AND BACK TO
12.3		K TO LADYSMITH:			
	PLAZA TA	AAIHOEK NOQHAZA, TO HELPMEKAAR ROA XI RANK (DROP OFF ONLY), BACK TO LYL ALONG THE SAME ROUTE.			
	STREET, STREET, MURCHIS LEFT TO	TIVE : AAIHOEK NOQHAZA, TO HELPMEKAAR, TO TURN RIGHT TO HYDE STREET INTO C.F.C LEFT TO EGERTON STREET, RIGHT DIAM SON STREET, TURN LEFT TO ALEXANDRA S BATTERY STREET , TO HOSPITAL BACK TO DUTE. (ONLY DROP OFF)	C, BA ANA S STREE	ACK TO HYDE STREET STREET, CONVENT S ET AND CROSS MURC	TAND FAIRDOUGH TREET TURN RIGHT TO HISON TO PORT ROAD,

			<b>transport</b> Department: Transport Province of KwaZulu-Natal		GAZETTE LGKZNG71-2018-JAN REGION: ALL	
1)	Ар	plication N	Number: APP0095441	2)	Gazette Number: LGKZNG71-2018-JAN	
3)	ĪD	<b>NO</b> . 58072	R MTSHALI 55886080 DUNDEE TRANSPORT ASSOCIATION	4)	Applicant Address: PO BOX 1264 DUNDEE 3000	
5)			nce Holder: NOT APPLICABLE APPLICABLE	6)	Existing Licence Holder Address: NOT APPLICABLE	
7)	Туј	pe of appli	cation: NEW OPERATING LICENCE	8)	Operating Licence Number: NOTAVAILABLE	
9)	Ve	hicle Type	: MINIBUS	10)	1 X 15 (SEATED) + 0 (STANDING)	
11)	Re	gion: UMZ	INYATHI			
12.1			R SERVICE FROM DUNDEE TAXI ASSOCIAT		TO POINT WITHIN PROVINCE OF KZN ONLY. N ROUTES.	_
12.2		PROCEED VICTORIA TO HELPI SHEPSTO	) ALONG SMITH STREET, TURN RIGHT INT STREET, LEFT INTO WILSON STREET (R3 MEKAAR, FOLLOW R33 TO POMEROY, TUR	O VIC 3), PR N INT	TAXI RANK TURN RIGHT INTO SMITH STREET, CTORIA STREET (R68), PROCEED ALONG ROCEED ALONG WILSON STREET, FOLLOW R33 TO SHEPSTONE STREET, PROCEED ALONG RANK AND RETURN ALONG THE FORWARD	3
12.3		ALTERNA AT HEIDE OFFRAME WITH ENI RIGHT IN RISSIK ST TURN LEE RETURN ALTERNA HEIDELBE JOHANNE PROCEEE NUGGET (M9), TUR NOORD S ALONG F	LBERG, FOLLOW N3 TO JOHANNESBURG, PINTO SIEMERT ROAD (M31), PROCEED W STREET OFFRAMP INTO ANDERSON STR TO NUGGET STREET, TURN LEFT INTO CO REET (M9), TURN RIGHT INTO DE VILLIER TINTO NOORD STREET (JOHANNESBURG ALONG THE FORWARD ROUTE IN REVERS TIVE ROUTE 2: FROM DUNDEE TAXI RANK ERG. AT HEIDELBERG TURN RIGHT INTO N SBURG, TURN RIGHT INTO M2, PROCEED D WITH SIEMERT ROAD, INTO END STREET STREET, TURN RIGHT INTO COMMISSIONE IN RIGHT INTO DE VILLIERS STREET, TURN TREET (JOHANNESBURG RAILWAY STATIG DRWARD ROUTE REVERSE.	TURN TURN S EET, MMIS S STR PRO B RAIL PRO B RAIL T, INT ER ST	GIEMERT ROAD, INTO END STREET, PROCEED PROCEED WITH ANDERSON STREET, TURN SSIONER STREET (R24), TURN RIGHT INTO REET, TURN LEFT INTO WANDERERS STREET, LWAY TAXI RANK), OFFLOAD, LOAD AND CEED AS PER ROUTE ABOVE UP TO N3 AT WARDS JOHANNESBURG, FOLLOW N3 TO H M2 OFFRAMP INTO SIEMERT ROAD (M31), O ANDERSON STREET, TURN RIGHT INTO TREET (R24), TURN RIGHT INTO RISSIK STREET T WANDERERS STREET, TURN LEFT INTO	-
12.4		FROM DU RIGHT IN KARL LAN R614, TUF R602 TO I TURN LEF BYPASSII WITH N3 STREET, INTO PINI NEW GRE INTO MAS STREET, NO1 (CHU RIGHT IN	TO VICTORIA STREET (R68), PROCEED ALC IDMAN STREET, PROCEED ALONG KARL L RN LEFT INTO R602, FOLLOW R602 TO WAS ELANDSLAAGTE, PROCEED ALONG R602, <sup>-</sup> TINTO P32, TURN RIGHT INTO P325, PRO NG COLENSO, TURN RIGHT INTO P325, PRO TO PIETERMARITZBURG, TURN RIGHT AT I TURN LEFT INTO MASUKWANA (EAST STR TURN RIGHT INTO BOSHOFF STREET, TU E STREET TO CHURCH STREET TERMINAL EYTOWN ROAD LEFT INTO BHAMBATHA (G SUKWANA (EAST STREET), RIGHT INTO JAB LEFT INTO PIET- MARITZ STREET, LEFT IN JRCH / PINE) (KPC0031), AND RETURN INTO FO BERG STREET, RIGHT INTO EAST STREET	ONG \ ANDM SBANI TURN CEED CEED BHAM EET), RN LE NO1 REYT 3U ND TO PII O CHL EET, L	D TO FRERE, TURN LEFT INTO N3, PROCEED IBATHA (GREYTOWN ROAD) INTO CHURCH , TURN RIGHT INTO JABU NDLOVU (LOOP EFT INTO PIET-MARITZ STREET, TURN LEFT (CHURCH/ PINE) (KPC0031). TOWN ROAD) INTO CHURCH STREET, LEFT DLOVU (LOOP) STREET, RIGHT INTO BOSHOFF INE STREET, TO CHURCH STREET TERMINAL	

		<b>transport</b> Department: Transport <b>Province of KwaZulu-Nata</b>	1	GAZETTE LGKZNG71-2018-JAN REGION: ALL
12.5	1. PASSE	ONS/RESTRICTIONS INGERS MAY BE PICKED UI WHICH SHALL EXCLUDE BU	P AND / OR SET DOWN ONLY DESIGNATE IS STOPS.	ED TAXI RANKS OR TAXI
	LADYSMI	TH, AND JOHANNESBURG	AN, PIETERMARITZBURG, EMPANGENI, G NO PASSENGERS MAY BE PICKED UP EN TIL REACHING THE DESTINATION RANK.	
		E RETURN TRIP TO DUNDE RIAL DISTRICT OF DUNDE	E, NO PASSENGERS MAY BE SET DOWN E.	UNTIL REACHING THE
	PERMISS		E PROPERTY IS NOT PERMITTED WITHOU COPY OF WHICH MUST BE SUPPLIED TO CE	
	ROUTE, A	AS CONTEMPLATED BY SE	) AN AGREEMENT WITH THE OTHER OPE CTION 88 (2) (B) OF ACT 22 OF 2000, PICK IS NOT PERMITTED. A COPY OF SUCH A	(ING UP OR SETTING DOWN
	ACCOMM		T OR OFF-STREET, ONLY THE TAXIS THA ATED AREA MAY OCCUPY THE RANK, EX O HOLDING ARREARS.	
	OF ALL R	ANKS IN MUNICIPAL ARRE	AUTHORITY MUST BE PRODUCED WHEN ARS, IN PARTICULAR MAJOR TOWNS AN R-PROVINCIAL DESTINATIONS.	
		EHICLE MUST BE COVERED / INSURANCE.	BY MOTOR VEHICLE INSURANCE AS WI	ELL AS PERSONAL
	HAS BEE IT TRANS HAVING E OR AS A	N APPROVED AND ALLOCA SPIRE THAT THE ROUTE OF BEEN APPROVED BASED O	E OR PORTION OF HE ROUTE IS SUBJECT ATED IN GOOD FAITH AND SUCH ROUTE R PORTION THEREOF WILL, OR HAS CAU IN INCORRECT OR FALSE INFORMATION SUCH INSTANCE THE OPERATING LICEN	WILL BE INVALID SHOULD SED CONFLICT DUE TO IT SUPPLIED TO THE BOARD,
12.6	RIGHT IN TURN RIC PROCEEI	TO VICTORIA STREET (R68 GHT INTO R68 FOLLOW R68	IGHT INTO SMITH STREET, PROCEED AL 3), PROCEED ALONG VICTORIA STREET ( 3 TO NQUTHU, TURN RIGHT AT NQUTHU _A TAXI RANK, OFFLOAD, LOAD, AND RE <sup>-</sup>	R68), FOLLOW R68/R33, (R68), RIGHT INTO P50/3,
12.7	SMITH ST FOLLOW (R68/P54)	TREET, TURN RIGHT INTO \ R68/R33, TURN RIGHT INTO ), ACROSS P54 INTO P36/2,	TAXI RANK TURN RIGHT INTO SMITH ST /ICTORIA STREET (R68), PROCEED ALON D R68 FOLLOW R68 TO NQUTHU, TURN R PROCEED ALONG P36/2 TURN LEFT INTO ORWARD ROUTE IN REVERSE.	NG VICTORIA STREET (R68), RIGHT AT NQUTHU
	THE PICK STRICTLY NQUTHU THE ROU	Y AND IN ACCORDANCE WI TAXI ASSOCIATION DATED ITE MAY ONLY BE ALLOCA	VN OF PASSENGERS ON THIS ROUTE MU TH AGREEMENT BETWEEN DUNDEE TA 2006. 01. 03. TED TO THOSE MEMBERS AND VEHICLE ID APPROVED BY THE BOARD.	KI ASSOCIATION AND
12.8	ALONG S STREET ( TURN RIC ACROSS	MITH STREET, TURN RIGH (R68), TURN INTO KARL LAI GHT INTO R621, PROCEED THE BRIDGE INTO DANNH/	NDEE TAXI RANK TURN RIGHT INTO SMIT T INTO VICTORIA STREET (R68), PROCEE NDMAN, PROCEED ALONG KARL LANDM ALONG R621 TO HATTINGSPRUIT, FOLLO AUSER, TURN LEFT INTO MAIN STREET ( D AND RETURN ALONG THE FORWARD I	ED ALONG VICTORIA AN STREET, FOLLOW R68 OW R621 TO DANNHAUSER, R204) AND PROCEED TO



Transport



**REGION: ALL** 

12.9 FROM DUNDEE TAXI RANK TURN RIGHT INTO SMITH STREET, PROCEED ALONG SMITH STREET, TURN RIGHT INTO VICTORIA STREET (R68), PROCEED ALONG VICTORIA STREET (R68), TURN RIGHT INTO KARL LANDMAN STREET, PROCEED ALONG KARL LANDMAN, FOLLOW R68 TURN RIGHT INTO R621 PROCEED ALONG R621 TO HATTINGSPRUIT, FOLLOW R621 TO DANNHAUSER, FOLLOW R621 TO N11, TURN RIGHT INTO N11, FOLLOW N11 TO NEWCASTLE OFF RAMP, LEFT TO NEWCASTLE (ALLEN STREET), PROCEED ALONG ALLEN STREET TURN LEFT INTO TERMINUS STREET, PROCEED ALONG TERMINUS STREET, TURN RIGHT INTO NEWCASTLE TAXI RANK, OFFLOAD, LOAD AND RETURN ALONG THE FORWARD ROUTE IN REVERSE 12.10 DUNDEE TO LADYSMITH: FROM DUNDEE TAXI RANK TURN RIGHT INTO SMITH STREET. PROCEED ALONG SMITH STREET, TURN RIGHT INTO VICTORIA STREET (R68), PROCEED ALONG VICTORIA STREET (R68), TURN RIGHT INTO KARL LANDMAN STREET, PROCEED ALONG KARL LANDMAN STREET, TURN LEFT INTO R614, PROCEED ALONG R614, TURN LEFT INTO R602, PROCEED ALONG R602, TURN LEFT INTO N11, FOLLOW N11 TO LADYSMITH, PROCEED ALONG N11 STRAIGHT TO NEWCASTLE ROAD, PROCEED ALONG NEWCASTLE ROAD, TURN LEFT INTO WILLIS STREET, PROCEED WILLIS STREET, TURN RIGHT INTO ILLING STREET TAXI RANK, OFFLOAD ONLY. PROCEED ALONG ILLING STREET, TURN RIGHT INTO ALFRED STREET, TURN LEFT INTO CROWSHAW ROAD, PROCEED ALONG CROWSHAW ROAD, STRAIGHT INTO LYELL ROAD, PROCEED ALONG LYELL ROAD, AND TURN LEFT INTO LADYSMITH TAXI RANK, OFFLOAD, LOAD AND RETURN ALONG THE FORWARD ROUTE IN REVERSE. 12.11 DUNDEE TO SITHEMBILE TOWNSHIP, GLENCOE FROM DUNDEE TAXI RANK TURN RIGHT INTO SMITH STREET, PROCEED ALONG SMITH STREET, TURN RIGHT INTO VICTORIA STREET (R68), PROCEED ALONG VICTORIA STREET (R68), TURN RIGHT INTO KARL LANDMAN STREET, PROCEED ALONG KARL LANDMAN STREET, TURN LEFT INTO R614, PROCEED ALONG R614 INTO GLENCOE, TURN LEFT INTO BIGGAR STREET OR UITHOEK STREET, ACROSS MAIN STREET TO SITHEMBILE, OFFLOAD, LOAD AND RETURN ALONG THE FORWARD ROUTE IN REVERSE. DUNDEE TO GERMISTON ALTERNATIVE 1 FROM DUNDEE TAXI RANK TURN RIGHT INTO SMITH STREET, PROCEED ALONG SMITH STREET, TURN RIGHT INTO VICTORIA STREET (R68), PROCEED ALONG 12.12 VICTORIA STREET (R68), TURN RIGHT INTO KARL LANDMAN STREET, PROCEED ALONG KARL LANDMAN STREET (R68), FOLLOW R68, TURN RIGHT INTO R621, FOLLOW TO N11 TO HATTINGSPRUIT, FOLLOW R621 TO DANNHAUSER, FOLLOW R621 TO N11, TURN RIGHT INTO N11, FOLLOW N11 TO NEWCASTLE, PROCEED THOUGH NEWCASTLE TURN LEFT INTO R34 TOWARD (MEMEL), PROCEED ALONG R34 TO MEMEL, FOLLOW R34 TO VREDE, FOLLOW R34 TO CORNELIA (R103), FOLLOW R103, FOLLOW R103 TO VILLIERS, PROCEED ALONG R103 AND TURN RIGHT INTO N3, FOLLOW N3 TO HEIDELBERG, PROCEED AND ALONG N3 TO VOSLOORUS, PROCEED WITH N3 OFF RAMP INTO BARRY MARAIS ROAD (R21/MET43), PROCEED TO BOKSBURG/VOSLOORUS TAXI RANK PROCEED ALONG BARRY MARAIS ROAD (R21/MET 43) ON RAMP, INTO N3, PROCEED WITH N3, TO N17 OFF RAMP INTO OLIVIER ROAD (M53), PROCEED WITH M53 TO GERMISTON RAILWAY STATION TAXI RANK, OFFLOAD, LOAD AND RETURN ALONG THE FORWARD ROUTE IN REVERSE. ALTERNATIVE FROM DUNDEE TAXI RANK PROCEED AS PER ROUTE 14.1 ABOVE UP TO NEWCASTLE. BYPASS NEWCASTLE AND PROCEED ALONG N11 TO VOLKSRUS INTO LAINGSNEK STREET, PROCEED ALONG LAINGSNEK STREET, TURN LEFT INTO JOUBERT STREET, PROCEED ALONG JOUBERT STREET, TURN RIGHT INTO DAN PIENAAR STREET (R543), PROCEED ALONG DAN PIENAAR STREET, TURN RIGHT INTO R23. FOLLOW R23 TO STANDERTON (BOTHA STREET). PROCEED ALONG BOTHA STREET. TURN LEFT INTO LOMBAARD STREET, PROCEED ALONG LOMBAARD STREET, TURN LEFT INTO KROG STREET, PROCEED ALONG KROG STREET, EXIT STANDERTON ON R23, FOLLOW R23 PAST GREYLINGSTAD, FOLLOW R23 PAST BALFOUR, FOLLOW R23 TO HEIDELBERG, AT HEIDELBERG TURN RIGHT INTO N3 TOWARDS JOHANNESBURG, FOLLOW N3 TO VOSLOORUS, PROCEED WITH N3 OFF RAMP INTO BARRY MARAIS ROAD (R21/MET43), PROCEED TO BOKSBURG/VOKSLOORUS TAXI RANK, PROCEED ALONG BARRY MARAIS ROAD (R21/MET 43), ONRAMP INTO N3, PROCEED WITH N3 TO N17 INTERCHANGE, PROCEED WITH N3 RIGHT TO GERMISTON (N17 EAST), PROCEED WITH N17 OFF RAMP INTO OLIVIER ROAD (M53), PROCEED WITH M53 TO GERMISTON RAILWAY STATION TAXI RANK, OFFLOAD, LOAD AND RETURN ALONG THE FORWARD ROUTE IN REVERSE.

		<b>transport</b> Department: Transport <b>Province of KwaZulu-Natal</b>		<b>GAZETTE</b> LGKZNG71-2018-JAN REGION: ALL
12.13	RIGHT IN KARL LAN R621 PRC TURN RIG	INDEE TAXI RANK TURN RIGHT TO VICTORIA STREET (R68), PF IDMAN STREET, PROCEED ALC DCEED ALONG R621 TO HATTIN	INTO SMITH STREET, PROCEED AL ROCEED ALONG VICTORIA STREET ( DNG KARL LANDMAN STREET, FOLL IGSPRUIT, FOLLOW R621 TO DANNH G P38 TO ANNIEVILLE, KWAMDAKAN ARD ROUTE IN REVERSE.	(R68), TURN RIGHT INTO OW R68 TURN RIGHT INTO JAUSER, FOLLOW R621,
	CONDITIC ASSOCIA		ANNIVILLE AS PER THE INSTRUCTION	ON OF DUNDEE TAXI
	RIGHT IN BROWNIN PROCEEL STREET 1	INDEE TAXI RANK TURN RIGHT TO VICTORIA STREET (R68), PI NG STREET, PROCEED ALONG D ALONG UNION STREET, TURI	TINTO SMITH STREET, PROCEED AL ROCEED ALONG VICTORIA STREET ( BROWNING STREET, TURN RIGHT IN N LEFT INTO ARGYLL STREET, PROC IEVILLE, KWAMDAKANE TAXI RANK, EVERSE.	(R68), TURN LEFT INTO NTO UNION STREET, CEED ALONG ARGYLL
12.14	FROM DU ALONG N STREET F MAIN ROA PROCEEL WITH J. S DUTCH R ONLY AT ROAD, TU	3 OFF RAMP INTO M13, PROCE PINETOWN, AND OFFLOAD ONI AD M31, PROCEED WITH OLD M D WITH STAPPLETON ROAD (M . MARWICK HIGHWAY (M13) ON OAD (M13), PROCEED WITH OL YMCA. PROCEED WITH ALICE JRN LEFT INTO CRABBLE STRE URN AS PER RETURN ROUTE F	E UTE UP TO THE N3, PROCEED WITH ED WITH OLD MAIN ROAD (M31), TU Y. PROCEED WITH MOODLE STREE IAIN ROAD, TURN RIGHT INTO STAP 5), TURN LEFT INTO J. S. MARWICK I IRAMP, INTO N3, PROCEED WITH N3 D DUTCH ROAD STRAIGHT INTO ALL STREET (M4) TURN LEFT INTO ALBE IET, TURN LEFT INTO OSBORNE STR BELOW AND THE REMAINDER OF TH	RN RIGHT INTO MOODLE T, TURN RIGHT INTO OLD PLETON ROAD (M5) HIGHWAY (M13), PROCEED OFFRAMP INTO OLD ICE STREET, OFFLOAD RT STREET, THEN UMGENI REET, OFFLOAD AND LOAD
	FROM DU FERRY, P PROCEEL GREYTOV N3- OFF F TURN RIG STAPPLE HIGHWAY OFFRAMF STREET, STREET, STREET, STREET, STREET, JOURNEY	ROCEED TO KEATS DRIFT, PR D TO PIETERMARITZBURG, EN WN ROAD TO ONRAMP TO N3, RAMP INTO M13, LEFT INTO OL GHT INTO MODDLE STREET PIN GHT INTO OLD MAID ROAD (M3 TON ROAD (M5) PROCEED WIT / (M13), PROCEED WITH J. S. M P INTO OLD DUTCH ROAD (M13 OFFLOAD ONLY AT YMCA. PRO THEN INTO UMGENI ROAD, TU TO OSBORNE TAXI RANK, OFFL AINDER OF THE FORWARD RC DNS/RESTRICTIONS NO PICKIN	E SAME ROUTE UP TO POMEROY, PI OCEED TO GREYTOWN, PROCEED T FERING ALONG NEW GREYTOWN RO PROCEED WITH N3, BYPASS CATO F D MAIN ROAD (M31), PROCEED WITH IETOWN, OFFLOAD ONLY. PROCEED I), PROCEED WITH OLD MAIN ROAD H STAPPLETON ROAD (M5), TURN L ARWICK HIGHWAY (M13), INTO N3, F ), PROCEED WITH OLD DUTCH ROAD OCEED WITH ALICE STREET (M4) TU RN LEFT INTO CRABBLE STREET, TL OAD AND LOAD AND RETURN AS PE UTE IN REVERSE. G UP OF PASSENGERS IS ALLOWED ENGERS IS PERMITTED ON THE RE	TO NEW HANOVER, AND DAD, PROCEED WITH NEW RIDGE, PROCEED ALONG HOLD MAIN ROAD (M31), DWITH MOODLE STREET, M31, TURN RIGHT INTO EFT INTO J. S. MARWICK PROCEED WITH N3 D STRAIGHT INTO ALICE RN LEFT INTO ALBERT JRN LEFT INTO ALBERT JRN LEFT INTO OSBORNE ER RETURN ROUTE AND D ON THE FORWARD
	RETURN AVENUE	ROUTE FROM DURBAN TO DUI JOIN EPSON ROAD, UMGENI R N FREEWAY (N3) AND PROCEE	NDEE FROM OSBOURNE STREET TA DAD INTO LEOPOLD STREET, CANO D ALONG N3 AND THE REMAINDER (	NGATE ROAD, INTO THE
12.15	FROM DU RIGHT IN PROCEED	TO VICTORIA STREET (R68), PI D ALONG P33-2 TURN LEFT INT	F INTO SMITH STREET, PROCEED AL ROCEED ALONG VICTORIA STREET ( O P192, PROCEED ALONG P192 TUR LOAD, LOAD ALONG THE FORWARD	(R68), FOLLOW P33-2, RN INTO P359, FOLLOW P359
12.16	FROM DU PROCEEL CONRHIL	INDEE TAXI RANK TURN RIGHT D ALONG SMITH STREET, TURI	INTO SMITH STREET, PROCEED AL NRIGHT INTO VICTORIA STREET (R6 NG CORNHILL STREET STRAIGHT IN	ONG SMITH STREET, 8), TURN LEFT INTO

	transport	GAZETTE
GA.	Department:	LGKZNG71-2018-JAN
	Transport Province of KwaZulu-Natal	REGION: ALL
12.17	2. DUNDEE TO RORKE DRIFT (VIA BON DOU/DE WAAL).	
	FROM DUNDEE TAXI RANK TURN RIGHT INTO SMITH STREET, PROCEED RIGHT INTO VICTORIA STREET (R68), PROCEED ALONG VICTORIA STREE WILSON STREET (R33), PROCEED ALONG WILSON STREET, FOLLOW R33 BON DOU) PROCEED ALONG P190 TO RORKE DRIFT, SHIYANE MISSION, O ALONG THE FORWARD ROUTE IN REVERSAL.	T (R68), TURN LEFT INTO , TURN LEFT INTO P190 (VIA
	3. DUNDEE - POMEROY (VIA HELPMEKAAR).	
	FROM DUNDEE TAXI RANK TURN RIGHT INTO SMITH STREET, PROCEED RIGHT INTO VICTORIA STREET (R68), PROCEED ALONG VICTORIA STREE (R33), PROCEED ALONG WILSON STREET, FOLLOW R33 TO HELPMEKAAF TURN INTO SHEPSTONE STREET, PROCEED ALONG SHEPSTONE STREET TAXI RANK AND RETURN ALONG THE FORWARD ROUTE IN REVERSE.	T, LEFT INTO WILSON STREET R, FOLLOW R33 TO POMEROY,
12.18	FROM DUNDEE TAXI RANK RIGHT INTO SMITH STREET, PROCEED ALONG RIGHT INTO VICTORIA STREET (R68), PROCEED ALONG VICTORIA STREE PROCEED ALONG P33-2 TO WASBANK, PROCEED ALONG P33-2, TURN LE WASBANK TAXI RANK, OFFLOAD, LOAD, RETURN ALONG THE FORWARD	T (R68), FOLLOW P33-2, FT INTO STATION STREET,
12.19	FROM DUNDEE TAXI RANK TURN RIGHT INTO SMITH STREET, PROCEED A LEFT INTO VICTORIA STREET (R68), PROCEED WITH R68/33 BECOMING R 3) TO VRYHEID TOWN STRAIGHT INTO CHURCH STREET, TURN RIGHT INTO OFFLOAD ONLY. FROM VRYHEID TAXI RANK TURN LEFT INTO CHURCH S' CHURCH STREET STRAIGHT INTO STRETCH CRESCENT, TURN LEFT INTO RANK, AND OFFLOAD ONLY. FROM RAILWAY STATION TAXI RANK TURN F CRESCENT, PROCEED INTO CHURCH STREET, TURN RIGHT INTO VRYHE AND RETURN ALONG CHURCH STREET, INTO R33 AND PROCEED ALONG FORWARD ROUTE IN REVERSE	33, PROCEED WITH R33(P34- TO VRYHEID TAXI RANK, TREET, PROCEED ALONG D RAILWAY STATION TAXI RIGHT INTO STRECH ID TAXI RANK, LOAD ONLY
12.20	FROM DUNDEE TAXI RANK TURN RIGHT INTO SMITH STREET, PROCEED PROCEED ALONG SMITH STREET, TURN RIGHT INTO VICTORIA STREET ( CORPORATION STREET, PROCEED STRAIGHT INTO DUNDEE HOSPITAL, O ALONG FORWARD ROUTE IN REVERSE.	R68), TURN LEFT INTO
12.21	FROM DUNDEE TAXI RANK TURN RIGHT INTO SMITH STREET, PROCEED RIGHT INTO VICTORIA STREET (R68), AND TURN RIGHT INTO STRATHMOI RETURN ALONG FORWARD ROUTE IN REVERSE.	ALONG SMITH STREET, TURN RE, OFFLOAD, LOAD AND
12.22	FROM DUNDEE TAXI RANK TURN RIGHT INTO SMITH STREET, PROCEED A RIGHT INTO VICTORIA STREET (R68), TURN RIGHT INTO HAJEE JAMAL ST HAJEE JAMAL STREET, AND TURN RIGHT INTO PEACEVALE, OFFLOAD AN HAJEE JAMAL STREET INTO FORESTDALE, OFFLOAD, LOAD. FROM FORE COMMERCIAL STREET, PROCEED ALONG COMMERCIAL STREET STRAIG PROCEED ALONG WILSON STREET, TURN RIGHT INTO VICTORIA STREET VICTORIA STREET (R68), AND TURN LEFT INTO TAXI RANK.	REET, PROCEED ALONG ND LOAD. PROCEED WITH STDALE TURN RIGHT INTO HT INTO WILSON STREET,
12.23	9.5. PEACEVALE / FORESTDALE. FROM DUNDEE TAXI RANK TURN RIGHT INTO SMITH STREET, PROCEED LEFT INTO VICTORIA STREET (R68), TURN LEFT INTO BROWNING STREET BROWNING STREET STRAIGHT INTO MPATI ROAD, OFFLOAD, LOAD. FRO INTO UNION STREET, PROCEED ALONG UNION STREET, TURN LEFT INTO PICK N PAY CENTRE, OFFLOAD, LOAD. PROCEED ALONG KARL LANDMAN BEACONSFIELD STREET TO SPAR, OFFLOAD, LOAD.	Γ, AND PROCEED ALONG M MPATI ROAD TURN RIGHT O KARL LANDMAN STREET TO

		<b>transport</b> Department: Transport Province of KwaZulu-Nata	al	<b>GAZETTE</b> LGKZNG71-2018-JAN REGION: ALL
12.24	RIGHT IN TURN RIG R68 UP T LEFT TO ROAD, TI	ITO VICTORIA STREET (R6 GHT INTO R68, FOLLOW R6 O R34, TURN RIGHT INTO WARDS EMPANGENI (R34)	IGHT INTO SMITH STREET, PROCEED AI 8), PROCEED ALONG VICTORIA STREET 68 TO NQUTHU, PROCEED ALONG R68 T R34, FOLLOW R34 TO MELMOTH, FOLLO , PROCEED ALONG R34 TO EMPANGENI MAN STREET TAXI RANK, OFFLOAD, LOA	(R68), FOLLOW R68/R33, O BABANANGO, FOLLOW W R34 TO NKWALENI, TURN , STRAIGHT INTO MAIN
	LEFT INT VRYHEID INTO R66 TO R34, I (R34), PR	JNDEE TAXI RANK TURN R O VICTORIA STREET (R68) , TURN RIGHT INTO VRYH 6 , AND PROCEED TO ULUN FOLLOW R34 TO MELMOTH ROCEED ALONG R34 TO EM MAN STREET TAXI RANK, O	IGHT INTO SMITH STREET, PROCEED AI 9, PROCEED ALONG VICTORIA STREET ( EID BYPASS (R34) PROCEED ALONG R3- NDI TAXI RANK, OFFLOAD ONLY. FROM U 1, FOLLOW R34 TO NKWALENI, TURN LE IPANGENI STRAIGHT INTO MAIN ROAD, OFFLOAD, LOAD AND RETURN ALONG TH	R68), FOLLOW R68/R33 TO 4 TOWARDS ULUNDI (R34), JLUNDI TAXI RANK RÈTURN FT TOWARDS EMPANGENI TURN RIGHT INTO
12.25	INTO VIC PROCEE PROCEE	TORIA STREET (R68), PRC D ALONG WILSON STREET	IGHT INTO SMITH, PROCEED ALONG SM CEED ALONG VICTORIA STREET, LEFT , FOLLOW R33 TO HELPMEKAAR, FOLLO FOLLOW R33 TO TUGELA FERRY TAXI F	INTO WILSON STREET (R33), DW R33 TO POMEROY
12.26	FROM DU		IGHT INTO SMITH STREET, FROM SMITH 3 TO STRATHFORD FARM AND RETURN	

		<b>transport</b> Department: Transport Province of KwaZulu-Natal		<b>GAZETTE</b> LGKZNG71-2018-JAN REGION: ALL	
1)	Application N	Number: APP0095424	2)	Gazette Number: LGKZNG71-2018-JAN	
3)	Applicant: M ID NO. 49020 Association:		4)	Applicant Address: P.O. BOX 1146 GREYTOWN KWAZULU-NATAL	
				3250	
5)	Existing Lice ID NO. NOT A	nce Holder: NOT APPLICABLE APPLICABLE	6)	Existing Licence Holder Address: NOT APPLICABLE	
7)	Type of appli	cation: NEW OPERATING LICENCE	8)	Operating Licence Number: LKNKZN0112141	
9)	Vehicle Type	: MINIBUS TAXI	10)	1 X 9-16 (SEATED) + 0 (STANDING)	
11)	Region: UMZ	INYATHI			
12.1	NHLALAK From appr Jabula,into Cochraine Road,into Street,into Street,into Slatter Street	DZig-Zag Road,into Gwana Road,into Ngweny Road,into Makhwaca Road,into Zondi Road,in Hospital Road,intoDr.Gordin,into Dr.Elliot Roa DurbanStreet,into Voortrekker Street,into Cat Shepstone Street,into Erskine Street,in to Mc	/a Roa nto Inc d,into hcart \$ Cullur		\$

		<b>transport</b> Department: Transport Province of KwaZulu-Natal			GAZETTE LGKZNG71-2018-JAN REGION: ALL
1)	Application I	Number: APP0095435	2)	Gazette Number: LG	KZNG71-2018-JAN
3)	ID NO. 2016/3	ANILE INVESMENT (PTY) LTD 360366/07 WAAIHOEK TAXI ASSOCIATION	4)	Applicant Address: P.O BOX 74 WASBANK 2920	
5)	Existing Lice ID NO. 61110	ence Holder: T HLOMUKA 125560086	6)	Existing Licence Hol PO BOX 1670 EZAKHENI, LADYSM KWAZULU NATAL	
				3381	
7)	Type of appl	ication: NORMAL TRANSFER	8)	Operating Licence N	umber: LKNKZN0117670
9)	Vehicle Type	: NOT AVAILABLE	10)	1 X 14 (SEATED) + 0	(STANDING)
11)	Region: UTH	UKELA			
12.1	1. UITVA	L TO LADYSMITH:			
12.2	MAHWEN SCHOOL, HELPMEH ROAD, J( RANK (DF ALTERNA FROM UI TURN LEI TURN LEI WAAIHOE TO CRAW TO LYLLE	IVAL TAXI RANK, ESAMBANENI P361, DOU FT TO HELPMEKAAR ROAD, SGWEJE SECC FT TO SOMSHOEK, SPANDITHON, BACK TO EK NOQHAZA, FITTY PARK, BACK TO HELPI /SHAW STREET TO LYLLE STREET AND TU E STREET TO ILLINGS ROAD TACXI RANK A	FT TC TO S NOQ ET, TC ROAE GLAS DNDAE DHELI MEKA IRN T(	) HELPMEKAAR ROAD OMSHOEK VAALKOP HAZA, FITTY PARK, B, ) LYLLE STREET TURI TAXI RANK AND RET MAWENI HIGH SCHOO RY SCHOOL BACK TO PMEKAAR ROAD, TO I AR ROAD, STEDVILLE O PLAZA TAXI RANK (1	0, SGWEJE SECONDARY , SPANDIKRONI, BACK TO ACK TO HELMEKAAR N LEFT TO PLAZA TAXI 'URN. DL , EZIHLABATHINI, HELPMEKAAR ROAD, EKUNUKENI, TO : (DROP OFF), STRAIGHT
12.2		ENI TO LADYSMITH:			
	CRAWSH	UVUKENI , TO WAAIHOEK , NOQHAZA, FIT AW STREET TO LYLLE STREET, TURN LEF REET, TO ILLING STREET TAXI RANK AND	T TO	PLAZA RANK (DROP (	OFF), AND BACK TO
12.3		EK TO LADYSMITH:			
	PLAZA TA RETURN	AAIHOEK NOQHAZA, TO HELPMEKAAR ROA XI RANK (DROP OFF ONLY), BACK TO LYL ALONG THE SAME ROUTE.			
	STREET, STREET, MURCHIS LEFT TO	TIVE : AAIHOEK NOQHAZA, TO HELPMEKAAR, TO TURN RIGHT TO HYDE STREET INTO C.F.C LEFT TO EGERTON STREET, RIGHT DIAM SON STREET, TURN LEFT TO ALEXANDRA S BATTERY STREET , TO HOSPITAL BACK TO DUTE. (ONLY DROP OFF)	C, BA	ACK TO HYDE STREE STREET, CONVENT S ET AND CROSS MURC	T AND FAIRDOUGH TREET TURN RIGHT TO CHISON TO PORT ROAD,

			<b>transport</b> Department: Transport Province of KwaZulu-Natal		I	GAZETTE LGKZNG71-2018-JAN REGION: ALL
1)	Ар	plication I	Number: APP0095442	2)	Gazette Number: LGK	ZNG71-2018-JAN
3)	ĪD	NO. 58072	R MTSHALI 55886080 DUNDEE TRANSPORT ASSOCIATION	4)	Applicant Address: PO BOX 1264 DUNDEE 3000	
5)			nce Holder: NOT APPLICABLE APPLICABLE	6)	Existing Licence Hold NOT APPLICABLE	ler Address:
7)	Туј	pe of appli	ication: NEW OPERATING LICENCE	8)	Operating Licence Nu	Imber: NOTAVAILABLE
9)	Ve	hicle Type	: MINIBUS	10)	1 X 14 (SEATED) + 0 (	STANDING)
11)	Re	gion: UMZ	INYATHI			
12.1			R SERVICE FROM DUNDEE TAXI ASSOCIAT NG UP OR SETTING DOWN OF PASSENGE			/INCE OF KZN ONLY.
12.2		PROCEED VICTORIA TO HELPI SHEPSTO	POMEROY (VIA HELPMEKAAR) FROM DUN D ALONG SMITH STREET, TURN RIGHT INTO STREET, LEFT INTO WILSON STREET (R33 MEKAAR, FOLLOW R33 TO POMEROY, TUR DNE STREET, TURN LEFT INTO POMEROY T I REVERSE.	O VIC 3), PR N INT	TORIA STREET (R68), I OCEED ALONG WILSO O SHEPSTONE STREE	PROCEED ALONG ON STREET, FOLLOW R33 T, PROCEED ALONG
12.3		ALTERNA AT HEIDE OFFRAME WITH ENI RIGHT IN RISSIK ST TURN LEE RETURN ALTERNA HEIDELBE JOHANNE PROCEEE NUGGET (M9), TUR NOORD S ALONG F	TO JOHANNESBURG: TIVE ROUTE 1: FROM DUNDEE TAXI RANK LBERG, FOLLOW N3 TO JOHANNESBURG, PINTO SIEMERT ROAD (M31), PROCEED W D STREET OFFRAMP INTO ANDERSON STR TO NUGGET STREET, TURN LEFT INTO CO IREET (M9), TURN RIGHT INTO DE VILLIERS ALONG THE FORWARD ROUTE IN REVERS TIVE ROUTE 2: FROM DUNDEE TAXI RANK ERG. AT HEIDELBERG TURN RIGHT INTO N SBURG, TURN RIGHT INTO M2, PROCEED D WITH SIEMERT ROAD, INTO END STREET STREET, TURN RIGHT INTO COMMISSIONE IN RIGHT INTO DE VILLIERS STREET, TURN STREET (JOHANNESBURG RAILWAY STATIC ORWARD ROUTE REVERSE.	TURN ITH SI EET, MMIS S STR C RAIL PRO( 3 TOV WITH C, INTC ER ST	RIGHT INTO M2, PRO EMERT ROAD, INTO E PROCEED WITH ANDE SIONER STREET (R24) EET, TURN LEFT INTO WAY TAXI RANK), OFF CEED AS PER ROUTE A VARDS JOHANNESBUR M2 OFFRAMP INTO S ANDERSON STREET, REET (R24), TURN RIG WANDERERS STREE	CEED WITH M2 ND STREET, PROCEED RSON STREET, TURN N, TURN RIGHT INTO WANDERERS STREET, COAD, LOAD AND ABOVE UP TO N3 AT RG, FOLLOW N3 TO IEMERT ROAD (M31), , TURN RIGHT INTO HT INTO RISSIK STREET T, TURN LEFT INTO
12.4		FROM DU RIGHT IN KARL LAN R614, TUF R602 TO I TURN LEF BYPASSII WITH N3 STREET, INTO PINI NEW GRE INTO MAS STREET, NO1 (CHU RIGHT IN	TIVE ROUTE/S INDEE TAXI RANK TURN RIGHT INTO SMITH TO VICTORIA STREET (R68), PROCEED ALO IDMAN STREET, PROCEED ALONG KARL L RN LEFT INTO R602, FOLLOW R602 TO WAS ELANDSLAAGTE, PROCEED ALONG R602, T FT INTO P32, TURN RIGHT INTO P325, PRO NG COLENSO, TURN LEFT INTO P325, PRO TO PIETERMARITZBURG, TURN RIGHT AT B TURN LEFT INTO MASUKWANA (EAST STR TURN RIGHT INTO BOSHOFF STREET, TUI STREET TO CHURCH STREET TERMINAL SYTOWN ROAD LEFT INTO BHAMBATHA (G SUKWANA (EAST STREET), RIGHT INTO JAB LEFT INTO PIET- MARITZ STREET, LEFT INTO JRCH / PINE) (KPC0031), AND RETURN INTO TO BERG STREET, RIGHT INTO EAST STRE WN ROAD AND PROCEED ALONG THE REM	ONG V ANDM SBANH TURN CEED CEED SHAM EET), RN LE REYT SU ND TO PII D CHU EET, L	AN, TURN LEFT INTO I AN, TURN LEFT INTO I C, FOLLOW R602 TO W LEFT INTO N11, FOLLO TO P544, PROCEED T TO FRERE, TURN LEF BATHA (GREYTOWN R TURN RIGHT INTO JAE FT INTO PIET-MARITZ (CHURCH/ PINE) (KPCO DWN ROAD) INTO CHU LOVU (LOOP) STREET NE STREET, TO CHURC RCH STREET, LEFT IN EFT INTO CHURCH ST	B), TURN RIGHT INTO R614, PROCEED ALONG (ESSESNEK, FOLLOW DW N11 TO LADYSMITH, O COLENSO, TINTO N3, PROCEED (OAD) INTO CHURCH BU NDLOVU (LOOP STREET, TURN LEFT 0031). JRCH STREET, LEFT T, RIGHT INTO BOSHOFF CH STREET TERMINAL ITO WEST STREET, REET BECOMING OLD

		<b>transport</b> Department: Transport <b>Province of KwaZulu-Nata</b>	1	GAZETTE LGKZNG71-2018-JAN REGION: ALL
12.5		ONS/RESTRICTIONS	P AND / OR SET DOWN ONLY DESIGNATE	
		WHICH SHALL EXCLUDE BU		D TAXI RAINES OF TAXI
	LADYSMI	TH, AND JOHANNESBURG	AN, PIETERMARITZBURG, EMPANGENI, G NO PASSENGERS MAY BE PICKED UP EN IL REACHING THE DESTINATION RANK.	
		E RETURN TRIP TO DUNDE RIAL DISTRICT OF DUNDEE	E, NO PASSENGERS MAY BE SET DOWN E.	UNTIL REACHING THE
	PERMISS		PROPERTY IS NOT PERMITTED WITHOU COPY OF WHICH MUST BE SUPPLIED TO E	
	ROUTE, A	AS CONTEMPLATED BY SEC	) AN AGREEMENT WITH THE OTHER OPE CTION 88 (2) (B) OF ACT 22 OF 2000, PICK IS NOT PERMITTED. A COPY OF SUCH A(	ING UP OR SETTING DOWN
	ACCOMN		T OR OFF-STREET, ONLY THE TAXIS THA TED AREA MAY OCCUPY THE RANK, EXC HOLDING ARREARS.	
	OF ALL R	ANKS IN MUNICIPAL ARREA	AUTHORITY MUST BE PRODUCED WHEN ARS, IN PARTICULAR MAJOR TOWNS ANI A-PROVINCIAL DESTINATIONS.	
		EHICLE MUST BE COVERED ' INSURANCE.	) BY MOTOR VEHICLE INSURANCE AS WE	ELL AS PERSONAL
	HAS BEE IT TRANS HAVING E OR AS A	N APPROVED AND ALLOCA SPIRE THAT THE ROUTE OF BEEN APPROVED BASED O	OR PORTION OF HE ROUTE IS SUBJECT TED IN GOOD FAITH AND SUCH ROUTE V PORTION THEREOF WILL, OR HAS CAUS N INCORRECT OR FALSE INFORMATION SUCH INSTANCE THE OPERATING LICEN	WILL BE INVALID SHOULD SED CONFLICT DUE TO IT SUPPLIED TO THE BOARD,
12.6	RIGHT IN TURN RIC PROCEE	TO VICTORIA STREET (R68 GHT INTO R68 FOLLOW R68	IGHT INTO SMITH STREET, PROCEED ALO ), PROCEED ALONG VICTORIA STREET (F 3 TO NQUTHU, TURN RIGHT AT NQUTHU ( LA TAXI RANK, OFFLOAD, LOAD, AND RET	R68), FOLLOW R68/R33, R68), RIGHT INTO P50/3,
12.7	SMITH ST FOLLOW (R68/P54) OFFLOAD	TREET, TURN RIGHT INTO N R68/R33, TURN RIGHT INTO ), ACROSS P54 INTO P36/2, ), LOAD AND ALONG THE F	TAXI RANK TURN RIGHT INTO SMITH STI /ICTORIA STREET (R68), PROCEED ALON D R68 FOLLOW R68 TO NQUTHU, TURN R PROCEED ALONG P36/2 TURN LEFT INTO ORWARD ROUTE IN REVERSE.	IG VICTORIA STREET (R68), IGHT AT NQUTHU
	THE PICK STRICTLY NQUTHU THE ROU	Y AND IN ACCORDANCE WI TAXI ASSOCIATION DATED ITE MAY ONLY BE ALLOCAT	VN OF PASSENGERS ON THIS ROUTE MU TH AGREEMENT BETWEEN DUNDEE TAX 2006. 01. 03. FED TO THOSE MEMBERS AND VEHICLE I D APPROVED BY THE BOARD.	ASSOCIATION AND
12.8	ALONG S STREET TURN RIC ACROSS	MITH STREET, TURN RIGH (R68), TURN INTO KARL LAN GHT INTO R621, PROCEED A THE BRIDGE INTO DANNHA	NDEE TAXI RANK TURN RIGHT INTO SMIT T INTO VICTORIA STREET (R68), PROCEE NDMAN, PROCEED ALONG KARL LANDMA ALONG R621 TO HATTINGSPRUIT, FOLLO AUSER, TURN LEFT INTO MAIN STREET (F D AND RETURN ALONG THE FORWARD F	D ALONG VICTORIA AN STREET, FOLLOW R68 WW R621 TO DANNHAUSER, R204) AND PROCEED TO



Transport



**REGION: ALL** 

12.9 FROM DUNDEE TAXI RANK TURN RIGHT INTO SMITH STREET, PROCEED ALONG SMITH STREET, TURN RIGHT INTO VICTORIA STREET (R68), PROCEED ALONG VICTORIA STREET (R68), TURN RIGHT INTO KARL LANDMAN STREET, PROCEED ALONG KARL LANDMAN, FOLLOW R68 TURN RIGHT INTO R621 PROCEED ALONG R621 TO HATTINGSPRUIT, FOLLOW R621 TO DANNHAUSER, FOLLOW R621 TO N11, TURN RIGHT INTO N11, FOLLOW N11 TO NEWCASTLE OFF RAMP, LEFT TO NEWCASTLE (ALLEN STREET), PROCEED ALONG ALLEN STREET TURN LEFT INTO TERMINUS STREET, PROCEED ALONG TERMINUS STREET, TURN RIGHT INTO NEWCASTLE TAXI RANK, OFFLOAD, LOAD AND RETURN ALONG THE FORWARD ROUTE IN REVERSE 12.10 DUNDEE TO LADYSMITH: FROM DUNDEE TAXI RANK TURN RIGHT INTO SMITH STREET. PROCEED ALONG SMITH STREET, TURN RIGHT INTO VICTORIA STREET (R68), PROCEED ALONG VICTORIA STREET (R68), TURN RIGHT INTO KARL LANDMAN STREET, PROCEED ALONG KARL LANDMAN STREET, TURN LEFT INTO R614, PROCEED ALONG R614, TURN LEFT INTO R602, PROCEED ALONG R602, TURN LEFT INTO N11, FOLLOW N11 TO LADYSMITH, PROCEED ALONG N11 STRAIGHT TO NEWCASTLE ROAD, PROCEED ALONG NEWCASTLE ROAD, TURN LEFT INTO WILLIS STREET, PROCEED WILLIS STREET, TURN RIGHT INTO ILLING STREET TAXI RANK, OFFLOAD ONLY. PROCEED ALONG ILLING STREET, TURN RIGHT INTO ALFRED STREET, TURN LEFT INTO CROWSHAW ROAD, PROCEED ALONG CROWSHAW ROAD, STRAIGHT INTO LYELL ROAD, PROCEED ALONG LYELL ROAD, AND TURN LEFT INTO LADYSMITH TAXI RANK, OFFLOAD, LOAD AND RETURN ALONG THE FORWARD ROUTE IN REVERSE. 12.11 DUNDEE TO SITHEMBILE TOWNSHIP, GLENCOE FROM DUNDEE TAXI RANK TURN RIGHT INTO SMITH STREET, PROCEED ALONG SMITH STREET, TURN RIGHT INTO VICTORIA STREET (R68), PROCEED ALONG VICTORIA STREET (R68), TURN RIGHT INTO KARL LANDMAN STREET, PROCEED ALONG KARL LANDMAN STREET, TURN LEFT INTO R614, PROCEED ALONG R614 INTO GLENCOE, TURN LEFT INTO BIGGAR STREET OR UITHOEK STREET, ACROSS MAIN STREET TO SITHEMBILE, OFFLOAD, LOAD AND RETURN ALONG THE FORWARD ROUTE IN REVERSE. 12.12 DUNDEE TO GERMISTON ALTERNATIVE 1 FROM DUNDEE TAXI RANK TURN RIGHT INTO SMITH STREET, PROCEED ALONG SMITH STREET, TURN RIGHT INTO VICTORIA STREET (R68), PROCEED ALONG VICTORIA STREET (R68), TURN RIGHT INTO KARL LANDMAN STREET, PROCEED ALONG KARL LANDMAN STREET (R68), FOLLOW R68, TURN RIGHT INTO R621, FOLLOW TO N11 TO HATTINGSPRUIT, FOLLOW R621 TO DANNHAUSER, FOLLOW R621 TO N11, TURN RIGHT INTO N11, FOLLOW N11 TO NEWCASTLE, PROCEED THOUGH NEWCASTLE TURN LEFT INTO R34 TOWARD (MEMEL), PROCEED ALONG R34 TO MEMEL, FOLLOW R34 TO VREDE, FOLLOW R34 TO CORNELIA (R103), FOLLOW R103, FOLLOW R103 TO VILLIERS, PROCEED ALONG R103 AND TURN RIGHT INTO N3, FOLLOW N3 TO HEIDELBERG, PROCEED AND ALONG N3 TO VOSLOORUS, PROCEED WITH N3 OFF RAMP INTO BARRY MARAIS ROAD (R21/MET43), PROCEED TO BOKSBURG/VOSLOORUS TAXI RANK PROCEED ALONG BARRY MARAIS ROAD (R21/MET 43) ON RAMP, INTO N3, PROCEED WITH N3, TO N17 OFF RAMP INTO OLIVIER ROAD (M53), PROCEED WITH M53 TO GERMISTON RAILWAY STATION TAXI RANK, OFFLOAD, LOAD AND RETURN ALONG THE FORWARD ROUTE IN REVERSE. ALTERNATIVE FROM DUNDEE TAXI RANK PROCEED AS PER ROUTE 14.1 ABOVE UP TO NEWCASTLE. BYPASS NEWCASTLE AND PROCEED ALONG N11 TO VOLKSRUS INTO LAINGSNEK STREET, PROCEED ALONG LAINGSNEK STREET, TURN LEFT INTO JOUBERT STREET, PROCEED ALONG JOUBERT STREET, TURN RIGHT INTO DAN PIENAAR STREET (R543), PROCEED ALONG DAN PIENAAR STREET, TURN RIGHT INTO R23. FOLLOW R23 TO STANDERTON (BOTHA STREET). PROCEED ALONG BOTHA STREET. TURN LEFT INTO LOMBAARD STREET, PROCEED ALONG LOMBAARD STREET, TURN LEFT INTO KROG STREET, PROCEED ALONG KROG STREET, EXIT STANDERTON ON R23, FOLLOW R23 PAST GREYLINGSTAD, FOLLOW R23 PAST BALFOUR, FOLLOW R23 TO HEIDELBERG, AT HEIDELBERG TURN RIGHT INTO N3 TOWARDS JOHANNESBURG, FOLLOW N3 TO VOSLOORUS, PROCEED WITH N3 OFF RAMP INTO BARRY MARAIS ROAD (R21/MET43), PROCEED TO BOKSBURG/VOKSLOORUS TAXI RANK, PROCEED ALONG BARRY MARAIS ROAD (R21/MET 43), ONRAMP INTO N3, PROCEED WITH N3 TO N17 INTERCHANGE, PROCEED WITH N3 RIGHT TO GERMISTON (N17 EAST), PROCEED WITH N17 OFF RAMP INTO OLIVIER ROAD (M53), PROCEED WITH M53 TO GERMISTON RAILWAY STATION TAXI RANK. OFFLOAD, LOAD AND RETURN ALONG THE FORWARD ROUTE IN REVERSE.

	transport           Department:           Transport           Province of Kw		<b>GAZETTE</b> LGKZNG71-2018-JAN REGION: ALL
12.13	RIGHT INTO VICTORIA S KARL LANDMAN STREET R621 PROCEED ALONG F TURN RIGHT INTO P38, F	TREET (R68), PROCEED ALONG VICTO T, PROCEED ALONG KARL LANDMAN R621 TO HATTINGSPRUIT, FOLLOW R	7, PROCEED ALONG SMITH STREET, TURN ORIA STREET (R68), TURN RIGHT INTO STREET, FOLLOW R68 TURN RIGHT INTO 2621 TO DANNHAUSER, FOLLOW R621, E, KWAMDAKANE TAXI RANK, OFFLOAD, 25E.
	CONDITIONS: NO PICK U ASSOCIATION.	JP ALLOWED AT ANNIVILLE AS PER TI	HE INSTRUCTION OF DUNDEE TAXI
	RIGHT INTO VICTORIA S BROWNING STREET, PRO PROCEED ALONG UNION STREET TO P272 FOLLO		STREET, PROCEED ALONG ARGYLL
12.14	ALONG N3 OFF RAMP IN STREET PINETOWN, AND MAIN ROAD M31, PROCE PROCEED WITH STAPPL WITH J. S. MARWICK HIG DUTCH ROAD (M13), PRO ONLY AT YMCA. PROCEE ROAD, TURN LEFT INTO	NK FOLLOW ROUTE UP TO THE N3, P ITO M13, PROCEED WITH OLD MAIN R D OFFLOAD ONLY. PROCEED WITH M EED WITH OLD MAIN ROAD, TURN RIG LETON ROAD (M5), TURN LEFT INTO J GHWAY (M13) ONRAMP, INTO N3, PRO OCEED WITH OLD DUTCH ROAD STRA ED WITH ALICE STREET (M4) TURN LE CRABBLE STREET, TURN LEFT INTO	COAD (M31), TURN RIGHT INTO MOODLE OODLE STREET, TURN RIGHT INTO OLD GHT INTO STAPPLETON ROAD (M5) . S. MARWICK HIGHWAY (M13), PROCEED
	FERRY, PROCEED TO KE PROCEED TO PIETERMA GREYTOWN ROAD TO OI N3- OFF RAMP INTO M13 TURN RIGHT INTO MODE TURN RIGHT INTO OLD M STAPPLETON ROAD (M5) HIGHWAY (M13), PROCEI OFFRAMP INTO OLD DUT STREET, OFFLOAD ONLY STREET, THEN INTO UMO STREET, THEN INTO UMO STREET TO OSBORNE TA THE REMAINDER OF THE CONDITIONS/RESTRICTION	ARITZBURG, ENTERING ALONG NEW ( DNRAMP TO N3, PROCEED WITH N3, B 3, LEFT INTO OLD MAIN ROAD (M31), F DLE STREET PINETOWN, OFFLOAD OI MAID ROAD (M31), PROCEED WITH OL 5) PROCEED WITH STAPPLETON ROAD ED WITH J. S. MARWICK HIGHWAY (M TCH ROAD (M13), PROCEED WITH OL Y AT YMCA. PROCEED WITH ALICE ST IGENI ROAD, TURN LEFT INTO CRABB TAXI RANK, OFFLOAD AND LOAD AND E FORWARD ROUTE IN REVERSE. IONS NO PICKING UP OF PASSENGER	<ul> <li>/N, PROCEED TO NEW HANOVER, AND</li> <li>GREYTOWN ROAD, PROCEED WITH NEW</li> <li>YPASS CATO RIDGE, PROCEED ALONG</li> <li>PROCEED WITH OLD MAIN ROAD (M31),</li> <li>NLY. PROCEED WITH MOODLE STREET,</li> <li>LD MAIN ROAD M31, TURN RIGHT INTO</li> <li>D (M5), TURN LEFT INTO J. S. MARWICK</li> <li>113), INTO N3, PROCEED WITH N3</li> <li>D DUTCH ROAD STRAIGHT INTO ALICE</li> <li>IREET (M4) TURN LEFT INTO ALBERT</li> <li>GLE STREET, TURN LEFT INTO OSBORNE</li> <li>RETURN AS PER RETURN ROUTE AND</li> </ul>
	DUNDEE AND DURBAN. RETURN ROUTE FROM D AVENUE JOIN EPSON RO	DURBAN TO DUNDEE FROM OSBOUR OAD, UMGENI ROAD INTO LEOPOLD S	
12.15	RIGHT INTO VICTORIA S <sup>-</sup> PROCEED ALONG P33-2	TREET (R68), PROCEED ALONG VICT	ONG P192 TURN INTO P359, FOLLOW P359
12.16	FROM DUNDEE TAXI RAN PROCEED ALONG SMITH CONRHILL STREET, AND	NK TURN RIGHT INTO SMITH STREET H STREET, TURN RIGHT INTO VICTOR	, PROCEED ALONG SMITH STREET, IA STREET (R68), TURN LEFT INTO ET STRAIGHT INTO SIBONGILE. OFFLOAD,

	transport Department:	GAZETTE
	Transport Province of KwaZulu-Natal	REGION: ALL
12.17	2. DUNDEE TO RORKE DRIFT (VIA BON DOU/DE WAAL).	
	FROM DUNDEE TAXI RANK TURN RIGHT INTO SMITH STREET, PROCEED RIGHT INTO VICTORIA STREET (R68), PROCEED ALONG VICTORIA STREE WILSON STREET (R33), PROCEED ALONG WILSON STREET, FOLLOW R33 BON DOU) PROCEED ALONG P190 TO RORKE DRIFT, SHIYANE MISSION, ALONG THE FORWARD ROUTE IN REVERSAL.	ET (R68), TURN LEFT INTO 3, TURN LEFT INTO P190 (VIA
	3. DUNDEE - POMEROY (VIA HELPMEKAAR).	
	FROM DUNDEE TAXI RANK TURN RIGHT INTO SMITH STREET, PROCEED RIGHT INTO VICTORIA STREET (R68), PROCEED ALONG VICTORIA STREE (R33), PROCEED ALONG WILSON STREET, FOLLOW R33 TO HELPMEKAAI TURN INTO SHEPSTONE STREET, PROCEED ALONG SHEPSTONE STREE TAXI RANK AND RETURN ALONG THE FORWARD ROUTE IN REVERSE.	ET, LEFT INTO WILSON STREET R, FOLLOW R33 TO POMEROY,
12.18	FROM DUNDEE TAXI RANK RIGHT INTO SMITH STREET, PROCEED ALON RIGHT INTO VICTORIA STREET (R68), PROCEED ALONG VICTORIA STREE PROCEED ALONG P33-2 TO WASBANK, PROCEED ALONG P33-2, TURN LE WASBANK TAXI RANK, OFFLOAD, LOAD, RETURN ALONG THE FORWARD	ET (R68), FOLLOW P33-2, EFT INTO STATION STREET,
12.19	FROM DUNDEE TAXI RANK TURN RIGHT INTO SMITH STREET, PROCEED LEFT INTO VICTORIA STREET (R68), PROCEED WITH R68/33 BECOMING F 3) TO VRYHEID TOWN STRAIGHT INTO CHURCH STREET, TURN RIGHT IN OFFLOAD ONLY. FROM VRYHEID TAXI RANK TURN LEFT INTO CHURCH S CHURCH STREET STRAIGHT INTO STRETCH CRESCENT, TURN LEFT INTO RANK, AND OFFLOAD ONLY. FROM RAILWAY STATION TAXI RANK TURN I CRESCENT, PROCEED INTO CHURCH STREET, TURN RIGHT INTO VRYHE AND RETURN ALONG CHURCH STREET, INTO R33 AND PROCEED ALONG FORWARD ROUTE IN REVERSE	R33, PROCEED WITH R33(P34- ITO VRYHEID TAXI RANK, STREET, PROCEED ALONG O RAILWAY STATION TAXI RIGHT INTO STRECH EID TAXI RANK, LOAD ONLY
12.20	FROM DUNDEE TAXI RANK TURN RIGHT INTO SMITH STREET, PROCEED PROCEED ALONG SMITH STREET, TURN RIGHT INTO VICTORIA STREET CORPORATION STREET, PROCEED STRAIGHT INTO DUNDEE HOSPITAL, ALONG FORWARD ROUTE IN REVERSE.	(R68), TURN LEFT INTO
12.21	FROM DUNDEE TAXI RANK TURN RIGHT INTO SMITH STREET, PROCEED RIGHT INTO VICTORIA STREET (R68), AND TURN RIGHT INTO STRATHMO RETURN ALONG FORWARD ROUTE IN REVERSE.	ALONG SMITH STREET, TURN RE, OFFLOAD, LOAD AND
12.22	FROM DUNDEE TAXI RANK TURN RIGHT INTO SMITH STREET, PROCEED RIGHT INTO VICTORIA STREET (R68), TURN RIGHT INTO HAJEE JAMAL ST HAJEE JAMAL STREET, AND TURN RIGHT INTO PEACEVALE, OFFLOAD AI HAJEE JAMAL STREET INTO FORESTDALE, OFFLOAD, LOAD. FROM FORE COMMERCIAL STREET, PROCEED ALONG COMMERCIAL STREET STRAIG PROCEED ALONG WILSON STREET, TURN RIGHT INTO VICTORIA STREET VICTORIA STREET (R68), AND TURN LEFT INTO TAXI RANK.	TREET, PROCEED ALONG ND LOAD. PROCEED WITH ESTDALE TURN RIGHT INTO GHT INTO WILSON STREET,
12.23	9.5. PEACEVALE / FORESTDALE. FROM DUNDEE TAXI RANK TURN RIGHT INTO SMITH STREET, PROCEED LEFT INTO VICTORIA STREET (R68), TURN LEFT INTO BROWNING STREE BROWNING STREET STRAIGHT INTO MPATI ROAD, OFFLOAD, LOAD. FRO INTO UNION STREET, PROCEED ALONG UNION STREET, TURN LEFT INTO PICK N PAY CENTRE, OFFLOAD, LOAD. PROCEED ALONG KARL LANDMAN BEACONSFIELD STREET TO SPAR, OFFLOAD, LOAD.	T, AND PROCEED ALONG M MPATI ROAD TURN RIGHT O KARL LANDMAN STREET TO

	transport         Department:         Transport         Province of KwaZulu-Natal	<b>GAZETTE</b> LGKZNG71-2018-JAN REGION: ALL
12.24	FROM DUNDEE TAXI RANK TURN RIGHT INTO SMITH STREET, PROCEED RIGHT INTO VICTORIA STREET (R68), PROCEED ALONG VICTORIA STREE TURN RIGHT INTO R68, FOLLOW R68 TO NQUTHU, PROCEED ALONG R68 R68 UP TO R34, TURN RIGHT INTO R34, FOLLOW R34 TO MELMOTH, FOLL LEFT TOWARDS EMPANGENI (R34), PROCEED ALONG R34 TO EMPANGEN ROAD, TURN RIGHT INTO WEIGHTMAN STREET TAXI RANK, OFFLOAD, LC FORWARD ROUTE IN REVERSE.	T (R68), FOLLOW R68/R33, TO BABANANGO, FOLLOW OW R34 TO NKWALENI, TURN NI, STRAIGHT INTO MAIN
	ALTERNATIVE FROM DUNDEE TAXI RANK TURN RIGHT INTO SMITH STREET, PROCEED LEFT INTO VICTORIA STREET (R68), PROCEED ALONG VICTORIA STREET VRYHEID, TURN RIGHT INTO VRYHEID BYPASS (R34) PROCEED ALONG R INTO R66, AND PROCEED TO ULUNDI TAXI RANK, OFFLOAD ONLY. FROM TO R34, FOLLOW R34 TO MELMOTH, FOLLOW R34 TO NKWALENI, TURN L (R34), PROCEED ALONG R34 TO EMPANGENI STRAIGHT INTO MAIN ROAD WEIGHTMAN STREET TAXI RANK, OFFLOAD, LOAD AND RETURN ALONG REVERSE.	(R68), FOLLOW R68/R33 TO 34 TOWARDS ULUNDI (R34), I ULUNDI TAXI RANK RETURN EFT TOWARDS EMPANGENI 0, TURN RIGHT INTO
12.25	FROM DUNDEE TAXI RANK TURN RIGHT INTO SMITH, PROCEED ALONG S INTO VICTORIA STREET (R68), PROCEED ALONG VICTORIA STREET, LEF PROCEED ALONG WILSON STREET, FOLLOW R33 TO HELPMEKAAR, FOLI PROCEED ALONG PASS POMEROY FOLLOW R33 TO TUGELA FERRY TAX ROUTE IN REVERSE.	T INTO WILSON STREET (R33), LOW R33 TO POMEROY
12.26	DUNDEE TO STRATHFORD FARM FROM DUNDEE TAXI RANK TURN RIGHT INTO SMITH STREET, FROM SMIT COMMERCIAL STREET FOLLOW R33 TO STRATHFORD FARM AND RETUR THE SAME ROUTE.	

		<b>transport</b> Department: Transport <b>Province of KwaZulu-Natal</b>		GAZETTE LGKZNG71-2018-JAN REGION: ALL	N
1)	Application	Number: APP0095443	2)	Gazette Number: LGKZNG71-2018-JAN	
3)	Applicant: M ID NO. 5807 Association		4)	Applicant Address: PO BOX 1264 DUNDEE 3000	
5)		ence Holder: NOT APPLICABLE APPLICABLE	6)	Existing Licence Holder Address: NOT APPLICABLE	
7)	Type of app	lication: NEW OPERATING LICENCE	8)	Operating Licence Number: NOTAVAILAB	_E
9)	Vehicle Type	e: MINIBUS	10)	1 X 15 (SEATED) + 0 (STANDING)	
11)	Region: UM	ZINYATHI			
12.1		R SERVICE FROM DUNDEE TAXI ASSOCIAT ING UP OR SETTING DOWN OF PASSENGE		TO POINT WITHIN PROVINCE OF KZN ONLY N ROUTES.	<i>'</i> .
12.2	PROCEE VICTORI TO HELP SHEPSTO	D ALONG SMITH STREET, TURN RIGHT INT A STREET, LEFT INTO WILSON STREET (R3 MEKAAR, FOLLOW R33 TO POMEROY, TUR	O VIC 3), PR N INT	TAXI RANK TURN RIGHT INTO SMITH STRE CTORIA STREET (R68), PROCEED ALONG ROCEED ALONG WILSON STREET, FOLLOW TO SHEPSTONE STREET, PROCEED ALONG RANK AND RETURN ALONG THE FORWARE	/ R33
12.3	ALTERNA AT HEIDE OFFRAM WITH EN RIGHT IN RISSIK S TURN LE RETURN ALTERNA HEIDELB JOHANN PROCEE NUGGET (M9), TUF NOORD S ALONG F	ELBERG, FOLLOW N3 TO JOHANNESBURG, P INTO SIEMERT ROAD (M31), PROCEED W D STREET OFFRAMP INTO ANDERSON STF ITO NUGGET STREET, TURN LEFT INTO CC TREET (M9), TURN RIGHT INTO DE VILLIER FT INTO NOORD STREET (JOHANNESBURG ALONG THE FORWARD ROUTE IN REVERS ATIVE ROUTE 2: FROM DUNDEE TAXI RANK ERG. AT HEIDELBERG TURN RIGHT INTO N ESBURG, TURN RIGHT INTO M2, PROCEED D WITH SIEMERT ROAD, INTO END STREET STREET, TURN RIGHT INTO COMMISSIONI RN RIGHT INTO DE VILLIERS STREET, TURN STREET (JOHANNESBURG RAILWAY STATI FORWARD ROUTE REVERSE.	TURN (ITH S REET, MMIS S STR B RAIL BE. ( PRO( 13 TOV ) WITH (, INT( ER ST N LEF	GIEMERT ROAD, INTO END STREET, PROCE PROCEED WITH ANDERSON STREET, TUR SSIONER STREET (R24), TURN RIGHT INTO REET, TURN LEFT INTO WANDERERS STRE LWAY TAXI RANK), OFFLOAD, LOAD AND CEED AS PER ROUTE ABOVE UP TO N3 AT WARDS JOHANNESBURG, FOLLOW N3 TO H M2 OFFRAMP INTO SIEMERT ROAD (M31) O ANDERSON STREET, TURN RIGHT INTO TREET (R24), TURN RIGHT INTO RISSIK STR T WANDERERS STREET, TURN LEFT INTO	ED RN ET,
12.4	FROM DU RIGHT IN KARL LA R614, TU R602 TO TURN LE BYPASSI WITH N3 STREET, STREET, INTO PIN NEW GR INTO MA STREET, NO1 (CH RIGHT IN	ITO VICTORIA STREET (R68), PROCEED AL NDMAN STREET, PROCEED ALONG KARL L RN LEFT INTO R602, FOLLOW R602 TO WA ELANDSLAAGTE, PROCEED ALONG R602, FT INTO P32, TURN RIGHT INTO P325, PRO NG COLENSO, TURN LEFT INTO R103, PRO TO PIETERMARITZBURG, TURN RIGHT AT TURN LEFT INTO MASUKWANA (EAST STR , TURN RIGHT INTO BOSHOFF STREET, TU IE STREET TO CHURCH STREET TERMINAL EYTOWN ROAD LEFT INTO BHAMBATHA (G SUKWANA (EAST STREET), RIGHT INTO JA LEFT INTO PIET- MARITZ STREET, LEFT IN URCH / PINE) (KPC0031), AND RETURN INTO ITO BERG STREET, RIGHT INTO EAST STR	ONG \ ANDM SBANI TURN CEED CEED BHAM EET), RN LE . NO1 REYT BU NC TO PI O CHU EET, L	D TO FRERE, TURN LEFT INTO N3, PROCEE IBATHA (GREYTOWN ROAD) INTO CHURCH , TURN RIGHT INTO JABU NDLOVU (LOOP EFT INTO PIET-MARITZ STREET, TURN LEF (CHURCH/ PINE) (KPC0031). TOWN ROAD) INTO CHURCH STREET, LEFT DLOVU (LOOP) STREET, RIGHT INTO BOSH INE STREET, TO CHURCH STREET TERMIN	D DNG W ITH, D I T OFF AL

		<b>transport</b> Department: Transport Province of KwaZulu-Nata	1	GAZETTE LGKZNG71-2018-JAN REGION: ALL
12.5		DNS/RESTRICTIONS	P AND / OR SET DOWN ONLY DESIGNATE	D TAXI RANKS OR TAXI
	STOPS, V	VHICH SHALL EXCLUDE BU	IS STOPS.	
	LADYSMI	TH, AND JOHANNESBURG	AN, PIETERMARITZBURG, EMPANGENI, G NO PASSENGERS MAY BE PICKED UP EN 'IL REACHING THE DESTINATION RANK.	
		E RETURN TRIP TO DUNDE RIAL DISTRICT OF DUNDE	E, NO PASSENGERS MAY BE SET DOWN E.	UNTIL REACHING THE
	PERMISS		PROPERTY IS NOT PERMITTED WITHOU COPY OF WHICH MUST BE SUPPLIED TO E	
	ROUTE, A	AS CONTEMPLATED BY SEC	) AN AGREEMENT WITH THE OTHER OPE CTION 88 (2) (B) OF ACT 22 OF 2000, PICK IS NOT PERMITTED. A COPY OF SUCH A(	ING UP OR SETTING DOWN
	ACCOMM		T OR OFF-STREET, ONLY THE TAXIS THA TED AREA MAY OCCUPY THE RANK, EXO D HOLDING ARREARS.	
	OF ALL R	ANKS IN MUNICIPAL ARRE	AUTHORITY MUST BE PRODUCED WHEN ARS, IN PARTICULAR MAJOR TOWNS ANI A-PROVINCIAL DESTINATIONS.	
		EHICLE MUST BE COVERED INSURANCE.	) BY MOTOR VEHICLE INSURANCE AS WE	ELL AS PERSONAL
	HAS BEEI IT TRANS HAVING E OR AS A	N APPROVED AND ALLOCA PIRE THAT THE ROUTE OF BEEN APPROVED BASED O	OR PORTION OF HE ROUTE IS SUBJECT TED IN GOOD FAITH AND SUCH ROUTE V PORTION THEREOF WILL, OR HAS CAUS N INCORRECT OR FALSE INFORMATION SUCH INSTANCE THE OPERATING LICEN	WILL BE INVALID SHOULD SED CONFLICT DUE TO IT SUPPLIED TO THE BOARD,
12.6	RIGHT IN TURN RIC PROCEEL	TO VICTORIA STREET (R68 GHT INTO R68 FOLLOW R68	IGHT INTO SMITH STREET, PROCEED ALG ), PROCEED ALONG VICTORIA STREET (F 3 TO NQUTHU, TURN RIGHT AT NQUTHU ( LA TAXI RANK, OFFLOAD, LOAD, AND RET	R68), FOLLOW R68/R33, (R68), RIGHT INTO P50/3,
12.7	SMITH ST FOLLOW (R68/P54) OFFLOAD	REET, TURN RIGHT INTO N R68/R33, TURN RIGHT INTO ACROSS P54 INTO P36/2, D, LOAD AND ALONG THE F	TAXI RANK TURN RIGHT INTO SMITH ST /ICTORIA STREET (R68), PROCEED ALON D R68 FOLLOW R68 TO NQUTHU, TURN R PROCEED ALONG P36/2 TURN LEFT INTO ORWARD ROUTE IN REVERSE.	IG VICTORIA STREET (R68), IGHT AT NQUTHU
	THE PICK STRICTLY NQUTHU THE ROU	Y AND IN ACCORDANCE WI TAXI ASSOCIATION DATED TE MAY ONLY BE ALLOCAT	VN OF PASSENGERS ON THIS ROUTE MU TH AGREEMENT BETWEEN DUNDEE TAX 2006. 01. 03. FED TO THOSE MEMBERS AND VEHICLE I ID APPROVED BY THE BOARD.	I ASSOCIATION AND
12.8	ALONG S STREET ( TURN RIC ACROSS	MITH STREET, TURN RIGH (R68), TURN INTO KARL LAI GHT INTO R621, PROCEED THE BRIDGE INTO DANNH/	NDEE TAXI RANK TURN RIGHT INTO SMIT T INTO VICTORIA STREET (R68), PROCEE NDMAN, PROCEED ALONG KARL LANDMA ALONG R621 TO HATTINGSPRUIT, FOLLC AUSER, TURN LEFT INTO MAIN STREET (F D AND RETURN ALONG THE FORWARD F	ED ALONG VICTORIA AN STREET, FOLLOW R68 WW R621 TO DANNHAUSER, R204) AND PROCEED TO



Transport



**REGION: ALL** 

12.9 FROM DUNDEE TAXI RANK TURN RIGHT INTO SMITH STREET, PROCEED ALONG SMITH STREET, TURN RIGHT INTO VICTORIA STREET (R68), PROCEED ALONG VICTORIA STREET (R68), TURN RIGHT INTO KARL LANDMAN STREET, PROCEED ALONG KARL LANDMAN, FOLLOW R68 TURN RIGHT INTO R621 PROCEED ALONG R621 TO HATTINGSPRUIT, FOLLOW R621 TO DANNHAUSER, FOLLOW R621 TO N11, TURN RIGHT INTO N11, FOLLOW N11 TO NEWCASTLE OFF RAMP, LEFT TO NEWCASTLE (ALLEN STREET), PROCEED ALONG ALLEN STREET TURN LEFT INTO TERMINUS STREET, PROCEED ALONG TERMINUS STREET, TURN RIGHT INTO NEWCASTLE TAXI RANK, OFFLOAD, LOAD AND RETURN ALONG THE FORWARD ROUTE IN REVERSE 12.10 DUNDEE TO LADYSMITH: FROM DUNDEE TAXI RANK TURN RIGHT INTO SMITH STREET. PROCEED ALONG SMITH STREET, TURN RIGHT INTO VICTORIA STREET (R68), PROCEED ALONG VICTORIA STREET (R68), TURN RIGHT INTO KARL LANDMAN STREET, PROCEED ALONG KARL LANDMAN STREET, TURN LEFT INTO R614, PROCEED ALONG R614, TURN LEFT INTO R602, PROCEED ALONG R602, TURN LEFT INTO N11, FOLLOW N11 TO LADYSMITH, PROCEED ALONG N11 STRAIGHT TO NEWCASTLE ROAD, PROCEED ALONG NEWCASTLE ROAD, TURN LEFT INTO WILLIS STREET, PROCEED WILLIS STREET, TURN RIGHT INTO ILLING STREET TAXI RANK, OFFLOAD ONLY. PROCEED ALONG ILLING STREET, TURN RIGHT INTO ALFRED STREET, TURN LEFT INTO CROWSHAW ROAD, PROCEED ALONG CROWSHAW ROAD, STRAIGHT INTO LYELL ROAD, PROCEED ALONG LYELL ROAD, AND TURN LEFT INTO LADYSMITH TAXI RANK, OFFLOAD, LOAD AND RETURN ALONG THE FORWARD ROUTE IN REVERSE. 12.11 DUNDEE TO SITHEMBILE TOWNSHIP, GLENCOE FROM DUNDEE TAXI RANK TURN RIGHT INTO SMITH STREET, PROCEED ALONG SMITH STREET, TURN RIGHT INTO VICTORIA STREET (R68), PROCEED ALONG VICTORIA STREET (R68), TURN RIGHT INTO KARL LANDMAN STREET, PROCEED ALONG KARL LANDMAN STREET, TURN LEFT INTO R614, PROCEED ALONG R614 INTO GLENCOE, TURN LEFT INTO BIGGAR STREET OR UITHOEK STREET, ACROSS MAIN STREET TO SITHEMBILE, OFFLOAD, LOAD AND RETURN ALONG THE FORWARD ROUTE IN REVERSE. 12.12 DUNDEE TO GERMISTON ALTERNATIVE 1 FROM DUNDEE TAXI RANK TURN RIGHT INTO SMITH STREET, PROCEED ALONG SMITH STREET, TURN RIGHT INTO VICTORIA STREET (R68), PROCEED ALONG VICTORIA STREET (R68), TURN RIGHT INTO KARL LANDMAN STREET, PROCEED ALONG KARL LANDMAN STREET (R68), FOLLOW R68, TURN RIGHT INTO R621, FOLLOW TO N11 TO HATTINGSPRUIT, FOLLOW R621 TO DANNHAUSER, FOLLOW R621 TO N11, TURN RIGHT INTO N11, FOLLOW N11 TO NEWCASTLE, PROCEED THOUGH NEWCASTLE TURN LEFT INTO R34 TOWARD (MEMEL), PROCEED ALONG R34 TO MEMEL, FOLLOW R34 TO VREDE, FOLLOW R34 TO CORNELIA (R103), FOLLOW R103, FOLLOW R103 TO VILLIERS, PROCEED ALONG R103 AND TURN RIGHT INTO N3, FOLLOW N3 TO HEIDELBERG, PROCEED AND ALONG N3 TO VOSLOORUS, PROCEED WITH N3 OFF RAMP INTO BARRY MARAIS ROAD (R21/MET43), PROCEED TO BOKSBURG/VOSLOORUS TAXI RANK PROCEED ALONG BARRY MARAIS ROAD (R21/MET 43) ON RAMP, INTO N3, PROCEED WITH N3, TO N17 OFF RAMP INTO OLIVIER ROAD (M53), PROCEED WITH M53 TO GERMISTON RAILWAY STATION TAXI RANK, OFFLOAD, LOAD AND RETURN ALONG THE FORWARD ROUTE IN REVERSE. ALTERNATIVE FROM DUNDEE TAXI RANK PROCEED AS PER ROUTE 14.1 ABOVE UP TO NEWCASTLE. BYPASS NEWCASTLE AND PROCEED ALONG N11 TO VOLKSRUS INTO LAINGSNEK STREET, PROCEED ALONG LAINGSNEK STREET, TURN LEFT INTO JOUBERT STREET, PROCEED ALONG JOUBERT STREET, TURN RIGHT INTO DAN PIENAAR STREET (R543), PROCEED ALONG DAN PIENAAR STREET, TURN RIGHT INTO R23. FOLLOW R23 TO STANDERTON (BOTHA STREET). PROCEED ALONG BOTHA STREET. TURN LEFT INTO LOMBAARD STREET, PROCEED ALONG LOMBAARD STREET, TURN LEFT INTO KROG STREET, PROCEED ALONG KROG STREET, EXIT STANDERTON ON R23, FOLLOW R23 PAST GREYLINGSTAD, FOLLOW R23 PAST BALFOUR, FOLLOW R23 TO HEIDELBERG, AT HEIDELBERG TURN RIGHT INTO N3 TOWARDS JOHANNESBURG, FOLLOW N3 TO VOSLOORUS, PROCEED WITH N3 OFF RAMP INTO BARRY MARAIS ROAD (R21/MET43), PROCEED TO BOKSBURG/VOKSLOORUS TAXI RANK, PROCEED ALONG BARRY MARAIS ROAD (R21/MET 43), ONRAMP INTO N3, PROCEED WITH N3 TO N17 INTERCHANGE, PROCEED WITH N3 RIGHT TO GERMISTON (N17 EAST), PROCEED WITH N17 OFF RAMP INTO OLIVIER ROAD (M53), PROCEED WITH M53 TO GERMISTON RAILWAY STATION TAXI RANK. OFFLOAD, LOAD AND RETURN ALONG THE FORWARD ROUTE IN REVERSE.

		<b>transport</b> Department: Transport Province of KwaZulu-Natal		<b>GAZETTE</b> LGKZNG71-2018-JAN REGION: ALL
12.13	RIGHT IN KARL LAN R621 PRC TURN RIG	NDEE TAXI RANK TURN RIGHT TO VICTORIA STREET (R68), PI IDMAN STREET, PROCEED AL OCEED ALONG R621 TO HATTII	INTO SMITH STREET, PROCEED AL ROCEED ALONG VICTORIA STREET ( DNG KARL LANDMAN STREET, FOLL NGSPRUIT, FOLLOW R621 TO DANNH IG P38 TO ANNIEVILLE, KWAMDAKAN ARD ROUTE IN REVERSE.	(R68), TURN RIGHT INTO OW R68 TURN RIGHT INTO IAUSER, FOLLOW R621,
	CONDITIC ASSOCIA		ANNIVILLE AS PER THE INSTRUCTION	ON OF DUNDEE TAXI
	RIGHT IN BROWNIN PROCEEL STREET 1	NDEE TAXI RANK TURN RIGHT TO VICTORIA STREET (R68), PI IG STREET, PROCEED ALONG D ALONG UNION STREET, TUR	INTO SMITH STREET, PROCEED AL ROCEED ALONG VICTORIA STREET ( BROWNING STREET, TURN RIGHT IN N LEFT INTO ARGYLL STREET, PROC IEVILLE, KWAMDAKANE TAXI RANK, REVERSE.	(R68), TURN LEFT INTO NTO UNION STREET, CEED ALONG ARGYLL
12.14	FROM DU ALONG N STREET F MAIN ROA PROCEEL WITH J. S DUTCH R ONLY AT ROAD, TU	3 OFF RAMP INTO M13, PROCE PINETOWN, AND OFFLOAD ON AD M31, PROCEED WITH OLD M D WITH STAPPLETON ROAD (M . MARWICK HIGHWAY (M13) OI OAD (M13), PROCEED WITH OI YMCA. PROCEED WITH ALICE IRN LEFT INTO CRABBLE STRE JRN AS PER RETURN ROUTE I	TE UTE UP TO THE N3, PROCEED WITH ED WITH OLD MAIN ROAD (M31), TU LY. PROCEED WITH MOODLE STREE MAIN ROAD, TURN RIGHT INTO STAP 5), TURN LEFT INTO J. S. MARWICK I NRAMP, INTO N3, PROCEED WITH N3 LD DUTCH ROAD STRAIGHT INTO ALI STREET (M4) TURN LEFT INTO ALBE ET, TURN LEFT INTO OSBORNE STR BELOW AND THE REMAINDER OF TH	RN RIGHT INTO MOODLE T, TURN RIGHT INTO OLD PLETON ROAD (M5) HIGHWAY (M13), PROCEED OFFRAMP INTO OLD ICE STREET, OFFLOAD RT STREET, THEN UMGENI REET, OFFLOAD AND LOAD
	FROM DU FERRY, P PROCEEL GREYTOV N3- OFF F TURN RIG STAPPLE HIGHWAY OFFRAMF STREET, STREET, STREET, STREET, THE REM. CONDITIC JOURNEY DUNDEE	ROCEED TO KEATS DRIFT, PR D TO PIETERMARITZBURG, EN WN ROAD TO ONRAMP TO N3, RAMP INTO M13, LEFT INTO OL GHT INTO MODDLE STREET PIN GHT INTO OLD MAID ROAD (M3 TON ROAD (M5) PROCEED WIT ( (M13), PROCEED WITH J. S. M P INTO OLD DUTCH ROAD (M13 OFFLOAD ONLY AT YMCA. PRO OFFLOAD ONLY AT YMCA. PRO THEN INTO UMGENI ROAD, TU TO OSBORNE TAXI RANK, OFFL AINDER OF THE FORWARD RO DNS/RESTRICTIONS NO PICKIN (, NO SETTING DOWN OF PASS AND DURBAN. ROUTE FROM DURBAN TO DU	E SAME ROUTE UP TO POMEROY, PI OCEED TO GREYTOWN, PROCEED T FERING ALONG NEW GREYTOWN RO PROCEED WITH N3, BYPASS CATO F D MAIN ROAD (M31), PROCEED WITH JETOWN, OFFLOAD ONLY. PROCEED 1), PROCEED WITH OLD MAIN ROAD TH STAPPLETON ROAD (M5), TURN LI ARWICK HIGHWAY (M13), INTO N3, F OCEED WITH OLD DUTCH ROAD OCEED WITH ALICE STREET (M4) TUI RN LEFT INTO CRABBLE STREET, TL OAD AND LOAD AND RETURN AS PE OUTE IN REVERSE. IG UP OF PASSENGERS IS ALLOWED SENGERS IS PERMITTED ON THE RET NDEE FROM OSBOURNE STREET TA OAD INTO LEOPOLD STREET, CANOL	TO NEW HANOVER, AND DAD, PROCEED WITH NEW RIDGE, PROCEED ALONG HOLD MAIN ROAD (M31), WITH MOODLE STREET, M31, TURN RIGHT INTO EFT INTO J. S. MARWICK PROCEED WITH N3 D STRAIGHT INTO ALICE RN LEFT INTO ALBERT JRN LEFT INTO ALBERT JRN LEFT INTO OSBORNE ER RETURN ROUTE AND O ON THE FORWARD TURN JOURNEY BETWEEN XI RANK INTO FIRST
		N FREEWAY (N3) AND PROCEE	D ALONG N3 AND THE REMAINDER (	
12.15	FROM DU RIGHT IN PROCEED	TO VICTORIA STREET (R68), PI D ALONG P33-2 TURN LEFT INT	T INTO SMITH STREET, PROCEED AL ROCEED ALONG VICTORIA STREET ( O P192, PROCEED ALONG P192 TUR LOAD, LOAD ALONG THE FORWARD	(R68), FOLLOW P33-2, IN INTO P359, FOLLOW P359
12.16	PROCEED CONRHIL	D ALONG SMITH STREET, TURI	INTO SMITH STREET, PROCEED AL NRIGHT INTO VICTORIA STREET (R6 NG CORNHILL STREET STRAIGHT IN ARD ROUTE IN REVERSE.	8), TURN LEFT INTO

	transport         Department:         Transport         Province of KwaZulu-Natal	GAZETTE LGKZNG71-2018-JAN REGION: ALL
12.17	2. DUNDEE TO RORKE DRIFT (VIA BON DOU/DE WAAL).	
	FROM DUNDEE TAXI RANK TURN RIGHT INTO SMITH STREET, PROCEED RIGHT INTO VICTORIA STREET (R68), PROCEED ALONG VICTORIA STREE WILSON STREET (R33), PROCEED ALONG WILSON STREET, FOLLOW R33 BON DOU) PROCEED ALONG P190 TO RORKE DRIFT, SHIYANE MISSION, O ALONG THE FORWARD ROUTE IN REVERSAL.	T (R68), TURN LEFT INTO , TURN LEFT INTO P190 (VIA
	3. DUNDEE - POMEROY (VIA HELPMEKAAR).	
	FROM DUNDEE TAXI RANK TURN RIGHT INTO SMITH STREET, PROCEED RIGHT INTO VICTORIA STREET (R68), PROCEED ALONG VICTORIA STREE (R33), PROCEED ALONG WILSON STREET, FOLLOW R33 TO HELPMEKAAF TURN INTO SHEPSTONE STREET, PROCEED ALONG SHEPSTONE STREET TAXI RANK AND RETURN ALONG THE FORWARD ROUTE IN REVERSE.	T, LEFT INTO WILSON STREET R, FOLLOW R33 TO POMEROY,
12.18	FROM DUNDEE TAXI RANK RIGHT INTO SMITH STREET, PROCEED ALONG RIGHT INTO VICTORIA STREET (R68), PROCEED ALONG VICTORIA STREE PROCEED ALONG P33-2 TO WASBANK, PROCEED ALONG P33-2, TURN LE WASBANK TAXI RANK, OFFLOAD, LOAD, RETURN ALONG THE FORWARD	T (R68), FOLLOW P33-2, FT INTO STATION STREET,
12.19	FROM DUNDEE TAXI RANK TURN RIGHT INTO SMITH STREET, PROCEED A LEFT INTO VICTORIA STREET (R68), PROCEED WITH R68/33 BECOMING R 3) TO VRYHEID TOWN STRAIGHT INTO CHURCH STREET, TURN RIGHT INTO OFFLOAD ONLY. FROM VRYHEID TAXI RANK TURN LEFT INTO CHURCH S' CHURCH STREET STRAIGHT INTO STRETCH CRESCENT, TURN LEFT INTO RANK, AND OFFLOAD ONLY. FROM RAILWAY STATION TAXI RANK TURN F CRESCENT, PROCEED INTO CHURCH STREET, TURN RIGHT INTO VRYHE AND RETURN ALONG CHURCH STREET, INTO R33 AND PROCEED ALONG FORWARD ROUTE IN REVERSE	233, PROCEED WITH R33(P34- TO VRYHEID TAXI RANK, TREET, PROCEED ALONG O RAILWAY STATION TAXI RIGHT INTO STRECH ID TAXI RANK, LOAD ONLY
12.20	FROM DUNDEE TAXI RANK TURN RIGHT INTO SMITH STREET, PROCEED PROCEED ALONG SMITH STREET, TURN RIGHT INTO VICTORIA STREET ( CORPORATION STREET, PROCEED STRAIGHT INTO DUNDEE HOSPITAL, O ALONG FORWARD ROUTE IN REVERSE.	R68), TURN LEFT INTO
12.21	FROM DUNDEE TAXI RANK TURN RIGHT INTO SMITH STREET, PROCEED RIGHT INTO VICTORIA STREET (R68), AND TURN RIGHT INTO STRATHMOI RETURN ALONG FORWARD ROUTE IN REVERSE.	ALONG SMITH STREET, TURN RE, OFFLOAD, LOAD AND
12.22	FROM DUNDEE TAXI RANK TURN RIGHT INTO SMITH STREET, PROCEED A RIGHT INTO VICTORIA STREET (R68), TURN RIGHT INTO HAJEE JAMAL ST HAJEE JAMAL STREET, AND TURN RIGHT INTO PEACEVALE, OFFLOAD AN HAJEE JAMAL STREET INTO FORESTDALE, OFFLOAD, LOAD. FROM FORE COMMERCIAL STREET, PROCEED ALONG COMMERCIAL STREET STRAIG PROCEED ALONG WILSON STREET, TURN RIGHT INTO VICTORIA STREET VICTORIA STREET (R68), AND TURN LEFT INTO TAXI RANK.	REET, PROCEED ALONG ND LOAD. PROCEED WITH STDALE TURN RIGHT INTO HT INTO WILSON STREET,
12.23	9.5. PEACEVALE / FORESTDALE. FROM DUNDEE TAXI RANK TURN RIGHT INTO SMITH STREET, PROCEED	
	LEFT INTO VICTORIA STREET (R68), TURN LEFT INTO BROWNING STREET BROWNING STREET STRAIGHT INTO MPATI ROAD, OFFLOAD, LOAD. FRO INTO UNION STREET, PROCEED ALONG UNION STREET, TURN LEFT INTO PICK N PAY CENTRE, OFFLOAD, LOAD. PROCEED ALONG KARL LANDMAN BEACONSFIELD STREET TO SPAR, OFFLOAD, LOAD.	M MPATI ROAD TURN RIGHT

	<b>transport</b> Department:         Transport         Province of KwaZulu-Natal	<b>GAZETTE</b> LGKZNG71-2018-JAN REGION: ALL
12.24	FROM DUNDEE TAXI RANK TURN RIGHT INTO SMITH STREET, PROCEED RIGHT INTO VICTORIA STREET (R68), PROCEED ALONG VICTORIA STREET TURN RIGHT INTO R68, FOLLOW R68 TO NQUTHU, PROCEED ALONG R68 R68 UP TO R34, TURN RIGHT INTO R34, FOLLOW R34 TO MELMOTH, FOLL LEFT TOWARDS EMPANGENI (R34), PROCEED ALONG R34 TO EMPANGE ROAD, TURN RIGHT INTO WEIGHTMAN STREET TAXI RANK, OFFLOAD, LO FORWARD ROUTE IN REVERSE.	ET (R68), FOLLOW R68/R33, 3 TO BABANANGO, FOLLOW LOW R34 TO NKWALENI, TURN NI, STRAIGHT INTO MAIN
	ALTERNATIVE FROM DUNDEE TAXI RANK TURN RIGHT INTO SMITH STREET, PROCEED LEFT INTO VICTORIA STREET (R68), PROCEED ALONG VICTORIA STREET VRYHEID, TURN RIGHT INTO VRYHEID BYPASS (R34) PROCEED ALONG F INTO R66, AND PROCEED TO ULUNDI TAXI RANK, OFFLOAD ONLY. FROM TO R34, FOLLOW R34 TO MELMOTH, FOLLOW R34 TO NKWALENI, TURN I (R34), PROCEED ALONG R34 TO EMPANGENI STRAIGHT INTO MAIN ROAI WEIGHTMAN STREET TAXI RANK, OFFLOAD, LOAD AND RETURN ALONG REVERSE.	T (R68), FOLLOW R68/R33 TO R34 TOWARDS ULUNDI (R34), M ULUNDI TAXI RANK RETURN LEFT TOWARDS EMPANGENI D, TURN RIGHT INTO
12.25	FROM DUNDEE TAXI RANK TURN RIGHT INTO SMITH, PROCEED ALONG SINTO VICTORIA STREET (R68), PROCEED ALONG VICTORIA STREET, LEF PROCEED ALONG WILSON STREET, FOLLOW R33 TO HELPMEKAAR, FOL PROCEED ALONG PASS POMEROY FOLLOW R33 TO TUGELA FERRY TAX ROUTE IN REVERSE.	T INTO WILSON STREET (R33), LOW R33 TO POMEROY
12.26	DUNDEE TO STRATHFORD FARM FROM DUNDEE TAXI RANK TURN RIGHT INTO SMITH STREET, FROM SMI COMMERCIAL STREET FOLLOW R33 TO STRATHFORD FARM AND RETUR THE SAME ROUTE.	

			<b>transport</b> Department: Transport Province of KwaZulu-Natal			GAZETTE LGKZNG71-2018-JAN REGION: ALL
1)	Appli	cation N	lumber: APP0095444	2)	Gazette Number: LG	KZNG71-2018-JAN
3)	ID NO	<b>).</b> 87030	ZWANE 25426082 DUNDEE TRANSPORT ASSOCIATION	4)	Applicant Address: P.O BOX 1264 DUNDEE 2	
5)			nce Holder: NOT APPLICABLE APPLICABLE	6)	Existing Licence Hol NOT APPLICABLE	lder Address:
7)	Туре	of appli	cation: NEW OPERATING LICENCE	8)	Operating Licence N	umber: NOTAVAILABLE
9)	Vehic	le Type	: MINIBUS	10)	1 X 12 (SEATED) + 0	(STANDING)
11)	Regio	on: UMZ	INYATHI			
12.1			R SERVICE FROM DUNDEE TAXI ASSOCIAT			VINCE OF KZN ONLY.
12.2	PF VI TC SF	ROCEEL CTORIA D HELPN HEPSTC	POMEROY (VIA HELPMEKAAR) FROM DUN O ALONG SMITH STREET, TURN RIGHT INT O STREET, LEFT INTO WILSON STREET (R3 MEKAAR, FOLLOW R33 TO POMEROY, TUR INE STREET, TURN LEFT INTO POMEROY I REVERSE.	O VIC 3), PR N INT	TORIA STREET (R68), OCEED ALONG WILS O SHEPSTONE STRE	PROCEED ALONG ON STREET, FOLLOW R33 ET, PROCEED ALONG
12.3	AL AT OF WI RI RI RI RI AL H JOF NU (MC AL	TERNA HEIDE FRAMF ITH ENI GHT IN SSIK ST JRN LEF ETURN / TERNA IDELBE HANNE ROCEEE JGGET JGGET JGGET JORD S ONG F(	TO JOHANNESBURG: TIVE ROUTE 1: FROM DUNDEE TAXI RANK LBERG, FOLLOW N3 TO JOHANNESBURG, P INTO SIEMERT ROAD (M31), PROCEED W D STREET OFFRAMP INTO ANDERSON STR TO NUGGET STREET, TURN LEFT INTO CO REET (M9), TURN RIGHT INTO DE VILLIER TINTO NOORD STREET (JOHANNESBURG ALONG THE FORWARD ROUTE IN REVERS TIVE ROUTE 2: FROM DUNDEE TAXI RANK ERG. AT HEIDELBERG TURN RIGHT INTO N SBURG, TURN RIGHT INTO M2, PROCEED D WITH SIEMERT ROAD, INTO END STREET STREET, TURN RIGHT INTO COMMISSIONE N RIGHT INTO DE VILLIERS STREET, TURN TREET (JOHANNESBURG RAILWAY STATIC DRWARD ROUTE REVERSE.	TURN (ITH S REET, MMIS S STR B RAIL E E. PRO ( 13 TOV 0 WITH T, INT C ER ST	I RIGHT INTO M2, PRO IEMERT ROAD, INTO I PROCEED WITH AND SIONER STREET (R24 EET, TURN LEFT INTO WAY TAXI RANK), OF CEED AS PER ROUTE VARDS JOHANNESBL I M2 OFFRAMP INTO S O ANDERSON STREET REET (R24), TURN RIO WANDERERS STREE	DCEED WITH M2 END STREET, PROCEED ERSON STREET, TURN 4), TURN RIGHT INTO D WANDERERS STREET, FLOAD, LOAD AND ABOVE UP TO N3 AT IRG, FOLLOW N3 TO SIEMERT ROAD (M31), T, TURN RIGHT INTO GHT INTO RISSIK STREET ET, TURN LEFT INTO
12.4	FF RIV KA R0 R0 TU BY WI ST ST IN ST IN ST NO RIV	ROM DU GHT IN ARL LAN 314, TUF 602 TO E JRN LEF (PASSIN ITH N3 TREET, TO PINE EW GRE TO MAS TREET, TO MAS TREET, 10 (CHU GHT IN	TIVE ROUTE/S NDEE TAXI RANK TURN RIGHT INTO SMITH TO VICTORIA STREET (R68), PROCEED ALO IDMAN STREET, PROCEED ALONG KARL L RN LEFT INTO R602, FOLLOW R602 TO WAS ELANDSLAAGTE, PROCEED ALONG R602, TO P32, TURN RIGHT INTO P325, PRO NG COLENSO, TURN LEFT INTO R103, PRO TO PIETERMARITZBURG, TURN RIGHT AT I TURN LEFT INTO MASUKWANA (EAST STR TURN RIGHT INTO BOSHOFF STREET, TUI STREET TO CHURCH STREET TERMINAL SYTOWN ROAD LEFT INTO BHAMBATHA (G SUKWANA (EAST STREET), RIGHT INTO JAB LEFT INTO PIET- MARITZ STREET, LEFT IN IRCH / PINE) (KPC0031), AND RETURN INTO TO BERG STREET, RIGHT INTO EAST STRE VN ROAD AND PROCEED ALONG THE REM	ONG \ ANDM SBANI TURN CEED CEED BHAM EET), RN LE . NO1 REYT BU ND TO PII O CHL EET, L	/ICTÓRIA STREET (RE IAN, TURN LEFT INTO K, FOLLOW R602 TO V LEFT INTO N11, FOLL TO P544, PROCEED D TO FRERE, TURN LE BATHA (GREYTOWN I TURN RIGHT INTO JA IFT INTO PIET-MARITZ (CHURCH/ PINE) (KPC OWN ROAD) INTO CH ICOVU (LOOP) STREE NE STREET, TO CHUF IRCH STREET, LEFT I EFT INTO CHURCH S	38), TURN RIGHT INTO R614, PROCEED ALONG VESSESNEK, FOLLOW OW N11 TO LADYSMITH, TO COLENSO, FT INTO N3, PROCEED ROAD) INTO CHURCH BU NDLOVU (LOOP Z STREET, TURN LEFT CO031). URCH STREET, LEFT T, RIGHT INTO BOSHOFF RCH STREET TERMINAL NTO WEST STREET, TREET BECOMING OLD

		<b>transport</b> Department: Transport <b>Province of KwaZulu-Nata</b>	al	GAZETTE LGKZNG71-2018-JAN REGION: ALL
12.5		NS/RESTRICTIONS	P AND / OR SET DOWN ONLY DESIGNATE	TAXI RANKS OR TAXI
	STOPS, W	HICH SHALL EXCLUDE BU	JS STOPS.	
	LADYSMI	TH, AND JOHANNESBURG	AN, PIETERMARITZBURG, EMPANGENI, G NO PASSENGERS MAY BE PICKED UP EN TIL REACHING THE DESTINATION RANK.	
		ERETURN TRIP TO DUNDE RIAL DISTRICT OF DUNDE	EE, NO PASSENGERS MAY BE SET DOWN E.	UNTIL REACHING THE
	PERMISS		E PROPERTY IS NOT PERMITTED WITHOU COPY OF WHICH MUST BE SUPPLIED TO CE	
	ROUTE, A OF PASSE	S CONTEMPLATED BY SE	O AN AGREEMENT WITH THE OTHER OPE CTION 88 (2) (B) OF ACT 22 OF 2000, PICK IS NOT PERMITTED. A COPY OF SUCH A	KING UP OR SETTING DOWN
	ACCOMM		T OR OFF-STREET, ONLY THE TAXIS THA ATED AREA MAY OCCUPY THE RANK, EX D HOLDING ARREARS.	
	OF ALL R	ANKS IN MUNICIPAL ARRE	AUTHORITY MUST BE PRODUCED WHEN ARS, IN PARTICULAR MAJOR TOWNS AN R-PROVINCIAL DESTINATIONS.	
		HICLE MUST BE COVEREI INSURANCE.	D BY MOTOR VEHICLE INSURANCE AS WI	ELL AS PERSONAL
	HAS BEEN IT TRANS HAVING B OR AS A F	N APPROVED AND ALLOCA PIRE THAT THE ROUTE OF EEN APPROVED BASED C	E OR PORTION OF HE ROUTE IS SUBJECT ATED IN GOOD FAITH AND SUCH ROUTE R PORTION THEREOF WILL, OR HAS CAU ON INCORRECT OR FALSE INFORMATION SUCH INSTANCE THE OPERATING LICEN	WILL BE INVALID SHOULD SED CONFLICT DUE TO IT SUPPLIED TO THE BOARD,
12.6	RIGHT IN TURN RIG PROCEED	FO VICTORIA STREET (R68 GHT INTO R68 FOLLOW R68	RIGHT INTO SMITH STREET, PROCEED AL 8), PROCEED ALONG VICTORIA STREET ( 8 TO NQUTHU, TURN RIGHT AT NQUTHU LA TAXI RANK, OFFLOAD, LOAD, AND RE <sup>-</sup>	R68), FOLLOW R68/R33, (R68), RIGHT INTO P50/3,
12.7	SMITH ST FOLLOW (R68/P54)	REET, TURN RIGHT INTO ' R68/R33, TURN RIGHT INT , ACROSS P54 INTO P36/2,	E TAXI RANK TURN RIGHT INTO SMITH ST VICTORIA STREET (R68), PROCEED ALON O R68 FOLLOW R68 TO NQUTHU, TURN R , PROCEED ALONG P36/2 TURN LEFT INT( FORWARD ROUTE IN REVERSE.	NG VICTORIA STREET (R68), RIGHT AT NQUTHU
	THE PICK STRICTLY NQUTHU THE ROU	YAND IN ACCORDANCE W TAXI ASSOCIATION DATE TE MAY ONLY BE ALLOCA	WN OF PASSENGERS ON THIS ROUTE MU ITH AGREEMENT BETWEEN DUNDEE TA) D 2006. 01. 03. TED TO THOSE MEMBERS AND VEHICLE ND APPROVED BY THE BOARD.	KI ASSOCIATION AND
12.8	ALONG SI STREET ( TURN RIG ACROSS	MITH STREET, TURN RIGH R68), TURN INTO KARL LA HT INTO R621, PROCEED THE BRIDGE INTO DANNH	NDEE TAXI RANK TURN RIGHT INTO SMIT IT INTO VICTORIA STREET (R68), PROCEE NDMAN, PROCEED ALONG KARL LANDM ALONG R621 TO HATTINGSPRUIT, FOLLO AUSER, TURN LEFT INTO MAIN STREET ( AD AND RETURN ALONG THE FORWARD I	ED ALONG VICTORIA AN STREET, FOLLOW R68 OW R621 TO DANNHAUSER, R204) AND PROCEED TO



Transport



**REGION: ALL** 

12.9 FROM DUNDEE TAXI RANK TURN RIGHT INTO SMITH STREET, PROCEED ALONG SMITH STREET, TURN RIGHT INTO VICTORIA STREET (R68), PROCEED ALONG VICTORIA STREET (R68), TURN RIGHT INTO KARL LANDMAN STREET, PROCEED ALONG KARL LANDMAN, FOLLOW R68 TURN RIGHT INTO R621 PROCEED ALONG R621 TO HATTINGSPRUIT, FOLLOW R621 TO DANNHAUSER, FOLLOW R621 TO N11, TURN RIGHT INTO N11, FOLLOW N11 TO NEWCASTLE OFF RAMP, LEFT TO NEWCASTLE (ALLEN STREET), PROCEED ALONG ALLEN STREET TURN LEFT INTO TERMINUS STREET, PROCEED ALONG TERMINUS STREET, TURN RIGHT INTO NEWCASTLE TAXI RANK, OFFLOAD, LOAD AND RETURN ALONG THE FORWARD ROUTE IN REVERSE 12.10 DUNDEE TO LADYSMITH: FROM DUNDEE TAXI RANK TURN RIGHT INTO SMITH STREET. PROCEED ALONG SMITH STREET, TURN RIGHT INTO VICTORIA STREET (R68), PROCEED ALONG VICTORIA STREET (R68), TURN RIGHT INTO KARL LANDMAN STREET, PROCEED ALONG KARL LANDMAN STREET, TURN LEFT INTO R614, PROCEED ALONG R614, TURN LEFT INTO R602, PROCEED ALONG R602, TURN LEFT INTO N11, FOLLOW N11 TO LADYSMITH, PROCEED ALONG N11 STRAIGHT TO NEWCASTLE ROAD, PROCEED ALONG NEWCASTLE ROAD, TURN LEFT INTO WILLIS STREET, PROCEED WILLIS STREET, TURN RIGHT INTO ILLING STREET TAXI RANK, OFFLOAD ONLY. PROCEED ALONG ILLING STREET, TURN RIGHT INTO ALFRED STREET, TURN LEFT INTO CROWSHAW ROAD, PROCEED ALONG CROWSHAW ROAD, STRAIGHT INTO LYELL ROAD, PROCEED ALONG LYELL ROAD, AND TURN LEFT INTO LADYSMITH TAXI RANK, OFFLOAD, LOAD AND RETURN ALONG THE FORWARD ROUTE IN REVERSE. 12.11 DUNDEE TO SITHEMBILE TOWNSHIP, GLENCOE FROM DUNDEE TAXI RANK TURN RIGHT INTO SMITH STREET, PROCEED ALONG SMITH STREET, TURN RIGHT INTO VICTORIA STREET (R68), PROCEED ALONG VICTORIA STREET (R68), TURN RIGHT INTO KARL LANDMAN STREET, PROCEED ALONG KARL LANDMAN STREET, TURN LEFT INTO R614, PROCEED ALONG R614 INTO GLENCOE, TURN LEFT INTO BIGGAR STREET OR UITHOEK STREET, ACROSS MAIN STREET TO SITHEMBILE, OFFLOAD, LOAD AND RETURN ALONG THE FORWARD ROUTE IN REVERSE. DUNDEE TO GERMISTON ALTERNATIVE 1 FROM DUNDEE TAXI RANK TURN RIGHT INTO SMITH STREET, PROCEED ALONG SMITH STREET, TURN RIGHT INTO VICTORIA STREET (R68), PROCEED ALONG 12.12 VICTORIA STREET (R68), TURN RIGHT INTO KARL LANDMAN STREET, PROCEED ALONG KARL LANDMAN STREET (R68), FOLLOW R68, TURN RIGHT INTO R621, FOLLOW TO N11 TO HATTINGSPRUIT, FOLLOW R621 TO DANNHAUSER, FOLLOW R621 TO N11, TURN RIGHT INTO N11, FOLLOW N11 TO NEWCASTLE, PROCEED THOUGH NEWCASTLE TURN LEFT INTO R34 TOWARD (MEMEL), PROCEED ALONG R34 TO MEMEL, FOLLOW R34 TO VREDE, FOLLOW R34 TO CORNELIA (R103), FOLLOW R103, FOLLOW R103 TO VILLIERS, PROCEED ALONG R103 AND TURN RIGHT INTO N3, FOLLOW N3 TO HEIDELBERG, PROCEED AND ALONG N3 TO VOSLOORUS, PROCEED WITH N3 OFF RAMP INTO BARRY MARAIS ROAD (R21/MET43), PROCEED TO BOKSBURG/VOSLOORUS TAXI RANK PROCEED ALONG BARRY MARAIS ROAD (R21/MET 43) ON RAMP, INTO N3, PROCEED WITH N3, TO N17 OFF RAMP INTO OLIVIER ROAD (M53), PROCEED WITH M53 TO GERMISTON RAILWAY STATION TAXI RANK, OFFLOAD, LOAD AND RETURN ALONG THE FORWARD ROUTE IN REVERSE. ALTERNATIVE FROM DUNDEE TAXI RANK PROCEED AS PER ROUTE 14.1 ABOVE UP TO NEWCASTLE. BYPASS NEWCASTLE AND PROCEED ALONG N11 TO VOLKSRUS INTO LAINGSNEK STREET, PROCEED ALONG LAINGSNEK STREET, TURN LEFT INTO JOUBERT STREET, PROCEED ALONG JOUBERT STREET, TURN RIGHT INTO DAN PIENAAR STREET (R543), PROCEED ALONG DAN PIENAAR STREET, TURN RIGHT INTO R23. FOLLOW R23 TO STANDERTON (BOTHA STREET). PROCEED ALONG BOTHA STREET. TURN LEFT INTO LOMBAARD STREET, PROCEED ALONG LOMBAARD STREET, TURN LEFT INTO KROG STREET, PROCEED ALONG KROG STREET, EXIT STANDERTON ON R23, FOLLOW R23 PAST GREYLINGSTAD, FOLLOW R23 PAST BALFOUR, FOLLOW R23 TO HEIDELBERG, AT HEIDELBERG TURN RIGHT INTO N3 TOWARDS JOHANNESBURG, FOLLOW N3 TO VOSLOORUS, PROCEED WITH N3 OFF RAMP INTO BARRY MARAIS ROAD (R21/MET43), PROCEED TO BOKSBURG/VOKSLOORUS TAXI RANK, PROCEED ALONG BARRY MARAIS ROAD (R21/MET 43), ONRAMP INTO N3, PROCEED WITH N3 TO N17 INTERCHANGE, PROCEED WITH N3 RIGHT TO GERMISTON (N17 EAST), PROCEED WITH N17 OFF RAMP INTO OLIVIER ROAD (M53), PROCEED WITH M53 TO GERMISTON RAILWAY STATION TAXI RANK, OFFLOAD, LOAD AND RETURN ALONG THE FORWARD ROUTE IN REVERSE.

		<b>transport</b> Department: Transport <b>Province of KwaZulu-Natal</b>		GAZETTE LGKZNG71-2018-JAN REGION: ALL
12.13	RIGHT IN KARL LAN R621 PRC TURN RIG	INDEE TAXI RANK TURN RIGH TO VICTORIA STREET (R68), F IDMAN STREET, PROCEED AI DCEED ALONG R621 TO HATT	T INTO SMITH STREET, PROCEED ALC PROCEED ALONG VICTORIA STREET (F ONG KARL LANDMAN STREET, FOLLC INGSPRUIT, FOLLOW R621 TO DANNH, NG P38 TO ANNIEVILLE, KWAMDAKAN (ARD ROUTE IN REVERSE.	R68), TURN RIGHT INTO DW R68 TURN RIGHT INTO AUSER, FOLLOW R621,
	CONDITIC ASSOCIA		T ANNIVILLE AS PER THE INSTRUCTIC	ON OF DUNDEE TAXI
	RIGHT IN BROWNIN PROCEED STREET T	INDEE TAXI RANK TURN RIGH TO VICTORIA STREET (R68), F IG STREET, PROCEED ALONG D ALONG UNION STREET, TUF	T INTO SMITH STREET, PROCEED ALC PROCEED ALONG VICTORIA STREET (F BROWNING STREET, TURN RIGHT IN RN LEFT INTO ARGYLL STREET, PROC NIEVILLE, KWAMDAKANE TAXI RANK, G REVERSE.	R68), TURN LEFT INTO ITO UNION STREET, EED ALONG ARGYLL
12.14	FROM DU ALONG N STREET F MAIN ROA PROCEEL WITH J. S DUTCH R ONLY AT ROAD, TU	3 OFF RAMP INTO M13, PROC PINETOWN, AND OFFLOAD ON AD M31, PROCEED WITH OLD D WITH STAPPLETON ROAD (I . MARWICK HIGHWAY (M13) ( OAD (M13), PROCEED WITH O YMCA. PROCEED WITH ALICE JRN LEFT INTO CRABBLE STR URN AS PER RETURN ROUTE	TE DUTE UP TO THE N3, PROCEED WITH EED WITH OLD MAIN ROAD (M31), TUP NLY. PROCEED WITH MOODLE STREET MAIN ROAD, TURN RIGHT INTO STAPP M5), TURN LEFT INTO J. S. MARWICK H DNRAMP, INTO N3, PROCEED WITH N3 DLD DUTCH ROAD STRAIGHT INTO ALIGE STREET (M4) TURN LEFT INTO ALBEP EET, TURN LEFT INTO OSBORNE STRI BELOW AND THE REMAINDER OF THE	RN RIGHT INTO MOODLE F, TURN RIGHT INTO OLD PLETON ROAD (M5) IIGHWAY (M13), PROCEED OFFRAMP INTO OLD CE STREET, OFFLOAD RT STREET, THEN UMGENI EET, OFFLOAD AND LOAD
	FROM DU FERRY, P PROCEEL GREYTOV N3- OFF F TURN RIG STAPPLE HIGHWAY OFFRAMF STREET, STREET, STREET, THE REM, CONDITIC JOURNEY DUNDEE	ROCEED TO KEATS DRIFT, P TO PIETERMARITZBURG, EN WN ROAD TO ONRAMP TO N3 RAMP INTO M13, LEFT INTO O GHT INTO MODDLE STREET P GHT INTO OLD MAID ROAD (M TON ROAD (M5) PROCEED W (M13), PROCEED WITH J. S. P INTO OLD DUTCH ROAD (M1 OFFLOAD ONLY AT YMCA. PF THEN INTO UMGENI ROAD, TI TO OSBORNE TAXI RANK, OFF AINDER OF THE FORWARD R DNS/RESTRICTIONS NO PICKI (, NO SETTING DOWN OF PAS AND DURBAN.	HE SAME ROUTE UP TO POMEROY, PR ROCEED TO GREYTOWN, PROCEED TO ITERING ALONG NEW GREYTOWN RO , PROCEED WITH N3, BYPASS CATO R LD MAIN ROAD (M31), PROCEED WITH NETOWN, OFFLOAD ONLY. PROCEED 31), PROCEED WITH OLD MAIN ROAD N TH STAPPLETON ROAD (M5), TURN LE MARWICK HIGHWAY (M13), INTO N3, PI 3), PROCEED WITH OLD DUTCH ROAD COCEED WITH ALICE STREET (M4) TUR JRN LEFT INTO CRABBLE STREET, TU FLOAD AND LOAD AND RETURN AS PE OUTE IN REVERSE. NG UP OF PASSENGERS IS ALLOWED SENGERS IS PERMITTED ON THE RET	O NEW HANOVER, AND AD, PROCEED WITH NEW IDGE, PROCEED ALONG OLD MAIN ROAD (M31), WITH MOODLE STREET, M31, TURN RIGHT INTO EFT INTO J. S. MARWICK ROCEED WITH N3 O STRAIGHT INTO ALICE RN LEFT INTO ALBERT RN LEFT INTO ALBERT RN LEFT INTO ALBERT RN LEFT INTO OSBORNE R RETURN ROUTE AND ON THE FORWARD TURN JOURNEY BETWEEN
		N FREEWAY (N3) AND PROCE	ROAD INTO LEOPOLD STREET, CANON ED ALONG N3 AND THE REMAINDER C	
12.15	FROM DU RIGHT IN PROCEED	TO VICTORIA STREET (R68), F D ALONG P33-2 TURN LEFT IN	HT INTO SMITH STREET, PROCEED ALO PROCEED ALONG VICTORIA STREET (F TO P192, PROCEED ALONG P192 TURI FLOAD, LOAD ALONG THE FORWARD I	R68), FOLLOW P33-2, N INTO P359, FOLLOW P359
12.16	PROCEEL	D ALONG SMITH STREET, TUP	T INTO SMITH STREET, PROCEED ALC RN RIGHT INTO VICTORIA STREET (R68 ONG CORNHILL STREET STRAIGHT IN /ARD ROUTE IN REVERSE.	3), TURN LEFT INTO

	transport	GAZETTE
22	Department:	
	Transport Province of KwaZulu-Natal	REGION: ALL
12.17	2. DUNDEE TO RORKE DRIFT (VIA BON DOU	
12.17		
	RIGHT INTO VICTORIA STREET (R68), PROC WILSON STREET (R33), PROCEED ALONG V	TO SMITH STREET, PROCEED ALONG SMITH STREET, TURN EED ALONG VICTORIA STREET (R68), TURN LEFT INTO /ILSON STREET, FOLLOW R33, TURN LEFT INTO P190 (VIA KE DRIFT, SHIYANE MISSION, OFF LOAD, LOAD AND RETURN IL.
	3. DUNDEE - POMEROY (VIA HELPMEKAAR).	
	RIGHT INTO VICTORIA STREET (R68), PROC (R33), PROCEED ALONG WILSON STREET, F	TO SMITH STREET, PROCEED ALONG SMITH STREET, TURN EED ALONG VICTORIA STREET, LEFT INTO WILSON STREET FOLLOW R33 TO HELPMEKAAR, FOLLOW R33 TO POMEROY, O ALONG SHEPSTONE STREET, TURN LEFT INTO POMEROY (ARD ROUTE IN REVERSE.
12.18	RIGHT INTO VICTORIA STREET (R68), PROC PROCEED ALONG P33-2 TO WASBANK, PRO	ITH STREET, PROCEED ALONG SMITH STREET, TURN EED ALONG VICTORIA STREET (R68), FOLLOW P33-2, ICEED ALONG P33-2, TURN LEFT INTO STATION STREET, TURN ALONG THE FORWARD ROUTE IN REVERSE.
12.19	LEFT INTO VICTORIA STREET (R68), PROCE 3) TO VRYHEID TOWN STRAIGHT INTO CHU OFFLOAD ONLY. FROM VRYHEID TAXI RANK CHURCH STREET STRAIGHT INTO STRETCI RANK, AND OFFLOAD ONLY. FROM RAILWA CRESCENT, PROCEED INTO CHURCH STRE	O SMITH STREET, PROCEED ALONG SMITH STREET, TURN ED WITH R68/33 BECOMING R33, PROCEED WITH R33(P34- RCH STREET, TURN RIGHT INTO VRYHEID TAXI RANK, C TURN LEFT INTO CHURCH STREET, PROCEED ALONG I CRESCENT, TURN LEFT INTO RAILWAY STATION TAXI Y STATION TAXI RANK TURN RIGHT INTO STRECH ET, TURN RIGHT INTO VRYHEID TAXI RANK, LOAD ONLY O R33 AND PROCEED ALONG THE REMAINDER OF THE
12.20	PROCEED ALONG SMITH STREET, TURN RI	O SMITH STREET, PROCEED ALONG SMITH STREET, GHT INTO VICTORIA STREET (R68), TURN LEFT INTO HT INTO DUNDEE HOSPITAL, OFFLOAD, LOAD AND RETURN
12.21	FROM DUNDEE TAXI RANK TURN RIGHT IN RIGHT INTO VICTORIA STREET (R68), AND T RETURN ALONG FORWARD ROUTE IN REVE	TO SMITH STREET, PROCEED ALONG SMITH STREET, TURN TURN RIGHT INTO STRATHMORE, OFFLOAD, LOAD AND ERSE.
12.22	RIGHT INTO VICTORIA STREET (R68), TURN HAJEE JAMAL STREET, AND TURN RIGHT IN HAJEE JAMAL STREET INTO FORESTDALE, COMMERCIAL STREET, PROCEED ALONG C	O SMITH STREET, PROCEED ALONG SMITH STREET, TURN RIGHT INTO HAJEE JAMAL STREET, PROCEED ALONG ITO PEACEVALE, OFFLOAD AND LOAD. PROCEED WITH OFFLOAD, LOAD. FROM FORESTDALE TURN RIGHT INTO OMMERCIAL STREET STRAIGHT INTO WILSON STREET, RIGHT INTO VICTORIA STREET (R68), PROCEED ALONG ITO TAXI RANK.
12.23	9.5. PEACEVALE / FORESTDALE.	
	LEFT INTO VICTORIA STREET (R68), TURN L BROWNING STREET STRAIGHT INTO MPATI INTO UNION STREET, PROCEED ALONG UN	TO SMITH STREET, PROCEED ALONG SMITH STREET, TURN EFT INTO BROWNING STREET, AND PROCEED ALONG ROAD, OFFLOAD, LOAD. FROM MPATI ROAD TURN RIGHT ION STREET, TURN LEFT INTO KARL LANDMAN STREET TO CEED ALONG KARL LANDMAN STREET, TURN LEFT INTO D, LOAD.

	transport           Department:           Transport           Province of KwaZulu-Natal	<b>GAZETTE</b> LGKZNG71-2018-JAN REGION: ALL
12.24	RIGHT INTO VICTORIA STREET (R68) TURN RIGHT INTO R68, FOLLOW R68 R68 UP TO R34, TURN RIGHT INTO R LEFT TOWARDS EMPANGENI (R34), F	HT INTO SMITH STREET, PROCEED ALONG SMITH STREET, TURN PROCEED ALONG VICTORIA STREET (R68), FOLLOW R68/R33, TO NQUTHU, PROCEED ALONG R68 TO BABANANGO, FOLLOW 94, FOLLOW R34 TO MELMOTH, FOLLOW R34 TO NKWALENI, TURN ROCEED ALONG R34 TO EMPANGENI, STRAIGHT INTO MAIN N STREET TAXI RANK, OFFLOAD, LOAD AND RETURN ALONG THE
	LEFT INTO VICTORIA STREET (R68), VRYHEID, TURN RIGHT INTO VRYHEI INTO R66, AND PROCEED TO ULUNE TO R34, FOLLOW R34 TO MELMOTH, (R34), PROCEED ALONG R34 TO EMP	HT INTO SMITH STREET, PROCEED ALONG SMITH STREET, TURN PROCEED ALONG VICTORIA STREET (R68), FOLLOW R68/R33 TO D BYPASS (R34) PROCEED ALONG R34 TOWARDS ULUNDI (R34), I TAXI RANK, OFFLOAD ONLY. FROM ULUNDI TAXI RANK RETURN FOLLOW R34 TO NKWALENI, TURN LEFT TOWARDS EMPANGENI ANGENI STRAIGHT INTO MAIN ROAD, TURN RIGHT INTO FLOAD, LOAD AND RETURN ALONG THE FORWARD ROUTE IN
12.25	INTO VICTORIA STREET (R68), PROC PROCEED ALONG WILSON STREET,	HT INTO SMITH, PROCEED ALONG SMITH STREET, TURN RIGHT EED ALONG VICTORIA STREET, LEFT INTO WILSON STREET (R33), FOLLOW R33 TO HELPMEKAAR, FOLLOW R33 TO POMEROY OLLOW R33 TO TUGELA FERRY TAXI RANK AND RETURN ALONG
12.26		HT INTO SMITH STREET, FROM SMITH STREET TURN LEFT INTO TO STRATHFORD FARM AND RETURN WITH PASSENGERS USING

		transport			GAZETTE
2		Department: Transport			LGKZNG71-2018-JAN
	SALAR SALAR	Province of KwaZulu-Natal			REGION: ALL
1)	Application	Number: APP0095445	2)	Gazette Number: LGk	ZNG71-2018-JAN
3)	Applicant: T. ID NO. 68080 Association:		4)	Applicant Address: C140 NEWTOWN DURBAN KWAZULU NATAL 4000	
5)	Existing Lice ID NO. 70072	ence Holder: MG XULU 240592087	6)	Existing Licence Hold C 140 NEWTOWN INANDA, DURBAN KWAZULU NATAL KWA-ZULU NATAL 4310	der Address:
7)	<b>Type of appl</b> OPERATING	ication: DECEASED TRANSFER AND NEW LICENCE	8)	Operating Licence Nu	umber: LKNKZN0144522
9)	Vehicle Type		10)	1 X 13 (SEATED) + 0 (	(STANDING)
11)	Region: GRE	ATER NORTH			
	1.1EKUKHANYENI TO DURBAN FROM EMTSHEBHENI TAXI RANK(DESPATCHING POINT)ONM25/MR93, ALONG MR93, AROUND THA CIRCLE, PROCEED AND TURNING RIGHT INTO M27, ALONG M27 AND PROCEED INTO EKUKHANYENI, RETURN ALONG M27, TURNING LEFT INTO MR93, ALONG MR93, INTO KwaMASHU HIGHWAY(M25), ALONG M25, RIGHT INTO N2, ALONG THE N2, TURNING LEFT AT THE OFF-RAMP TO M21(INANDA ROAD) LEFT INTO INANDA ROAD, INTO SEA COW LAKE ROAD, RIGHT INTO NORTH COAST ROAD, INTO UMGENI ROAD AND CONTINUE AS PER(1.4)OR(1.5)BELOW, PICKING UP AND DROPPING OFF EN ROUTE.				
12.2	FROM EM TURNING INTO MRS LEFT INT SEA COW (1.4)OR(1	WE(SS)INANDA TO DURBAN ITSHEBHENI TAXI RANK ON MR25/MR93, A RIGHT INTO M27, AND PROCEED TO AMA 93, ALONG MR93, INTO KwaMASHU HIGHW O INANDA ROAD(M21)OFF-RAMP, LEFT INT / LAKE ROAD, RIGHT INTO NORTH COAST .5)BELOW.	TIKWE AY(M2 TINTO	E(SS), AND RETURN AL 25), ALONG M25, RIGH INANDA ROAD, ALON	LONG M27, TURN LEFT T INTO N2, ALONG N2, G INANDA ROAD, INTO
12.3	FROM EM ALONG M RETURN (M25),ALC ROAD, AL	II THWELENYE TO DURBAN ITSHEBHENI TAXI RANK ON MR25/MR93, A I27, PASSING HLOLOHOLO AND PROCEED TO M27, ALONG M27, LEFT INTO MR93, AL DNG M25, RIGHT INTO THE N2,LEFT INTO II LONG INANDA ROAD, INTO SEA COW LAKE ROAD AND CONTINUE AS PER(1.4)OR (1.5)	ALON ONG N NAND ROAL	IG ALONG ROAD TO N MR93, INTO MR936, INT A ROAD(M21) OFF-RAM D, RIGHT INTO NORTH	YONI THWELENYE, AND TO KwaMASHU HIGHWAY MP, LEFT INTO INANDA
12.4	NGOQOK FROM TH CIRCLE, HIGHWAY RAMP, LE SOLDIER	EBHENI TO DURBAN VIA NGOQOKAZI: AZI TO DURBAN IE STARTING POINT AT EMTSHEBHENI TAX TURNING RIGHT INTO M27, ALONG M27, LE ((M25), TURN RIGHT INTO N2, ALONG THE EFT INTO M21, INTO SEA COW LAKE ROAD 'S WAY AND PROCEED TO SOLDIER'S WAY TO WARWICK AVENUE, INTO CENTENARY	eft in N2, tu , righ ( taxi	TO MR93/M25, ALONG JRN LEFT INTO THE M IT INTO NORTH COAST RANK), OR (RIGHT IN	M25, INTO KwaMASHU 21 (INANDA ROAD)OFF- ſ ROAD, -(INTO TO LEOPOLD STREET,

		transport Department: Transport Province of KwaZulu-Nata	1	<b>GAZETTE</b> LGKZNG71-2018-JAN REGION: ALL
12.5	CONGO T FROM TH CIRCLE, 7 PROCEEL TURN LEI (R12), INT (RIGHT IN	FURNING RIGHT INTO M27 D TO CONGO AND RETURI FT INTO MR93, ALONG MR O UMGENI ROAD,-(INTO S	STHEBHENI TAXI RANK ON M25/MR93, A , ALONG M27, TURNING RIGHT INTO UN NALONG THE SAME ROUTE TURNING L 93, INTO KwaMASHU HIGHWAY (M25), IN OLDIER'S WAY AND PROCEED TO SOLI GHT INTO WARWICK AVENUE, INTO CEI	I-NAMED ROAD AND EFT INTO M27, ALONG M27, ITO NORTH COAST ROAD DIER'S WAY TAXI RANK), OR
	INTO BAY	ROAD,-(LEFT INTO ARGYLI ' TERRACE, RIGHT INTO S	E ROAD, RIGHT INTO BRICKHILL ROAD, TANGER STREET, LEFT INTO ORDNANC N STREET, RIGHT INTO FIELD STREET	CE ROAD, LEFT INTO
	SOLDIER RIGHT IN RANK. OR SOLDIER INTO WAI OR RIGHT IN	TO WARWICK AVENUE, IN S WAY, RIGHT INTO PINE RWICK AVENUE, INTO CEN TO LEOPOLD STREET, RIG	N STREET, INTO RUSSEL STREET, LEFT TO CENTENARY ROAD AND PROCEED T STREET, INTO RUSSEL STREET, LEFT II ITENARY ROAD AND PROCEED TO CEN SHT INTO WARWICK AVENUE, RIGHT IN ED TO SOLDIER'S WAY TAXI RANK.	TO CENTENARY ROAD TAXI NTO LEOPOLD SREET, RIGHT ITENARY ROAD TAXI RANK.
12.6	FROM TH CIRCLE, F (D138), AI (ETHEMB NEWLANI RETURN (M25), AL ROAD), A NORTH C	E STARTING POINT AT EM PROCEED STRAIGHT PASS ONG NEWLANDS EXPRES ENI)STORE TO EMEPHENI DS EXPRESS WAY, PROCE ALONG NEWLANDS EXPRI ONG M25, RIGHT INTO N2, LONG M21, INTO SEA COW OAST ROAD OR PROCEEL	EMACHOBENI (INANDA)/GWALA'S HOUS STHABHENI TAXI RANK ON M25/MR93, / SING INANDA POLICE STATION, ALONG SS WAY, TURNING LEFT INTO DALMENY AND RETURN ALONG DALMENNY ROAI ED ALONG NEWLANDS EXPRESS WAY ESS WAY, INTO MR93, ALONG MR93, INT ALONG N2,LEFT INTO M25 OFF-RAMP,- / LAKE ROAD, RIGHT INTO NORTH COA O ALONG THE OFF-RAMP, TURN LEFT IN ENI ROAD, AND CONTINUE AS PER (1.4	ALONG MR93,AROUND THE NEWLANDS EXPRESS WAY ROAD, CONTINUE PASSING D, TURNING LEFT INTO TO GWALA'S HOUSE AND TO KWAMASHU HIGHWAY (LEFT INTO M21 (INANDA ST ROAD, RIGHT INTO ITO M19(UMGENI ROAD)-INTO
12.7	INTO NEV CONTINU ALONG T TURN LEI CONTINU	E TAXI RANK AT EMSTHEE VLANDA EXPRESS WAY (P E ALONG THE ROADP138, HE ROAD TURNING RIGHT FT NEAR THE OLD POST O E PSAAING VUSUKUKHAN O UNTIL THE T-JUNCTION	BHENI ON M25/MR93, ALONG MR93 PAS 138), ALONG P138, TURING RIGHT AFTE TURNING RIGHT AFTER PASSING EMA INTO OLD MACHOBENI ROAD, ALONG FFICE BUILDING AND CONTINUE PASSI YA PRIMARY SCHOOL. AT THE T-JUNCT WITH M27 AND PROCEED TO EMTSHEB	ER PASSING EMASTEBHENI, STEBHISINI, CONTINUE OLD MACHOBENI ROAD, ING ZIMELENI STORE, FION WITH M27 AND
12.8	FROM TH CIRCLE, F TURNING NAMIBIA, NEWLANI KWAMAS CONTINU	E STARTING POINT AT EM PROCEED STRAIGHT PASS INTO F16 TREE ROAD, AL CONTINUE ALONG AN UN DS EXPRESS WAY, ALONG HU HIGHWAY (M25), ALON E ALONG THE OFF-RAMP	NAMIBIA (INANDA): NAMIBIA TO DURBA TSHEBHENI TAXI RANK ON M25/MR93, A SING INANDA POLICE STATION, ALONG ONG F16 TREE ROAD, TURNING LEFT IN NAMED ROAD, TURN RIGHT INTO F16 T NEWLANDS EXPRESS WAY, INTO MR9 G M25, TURN RIGHT INTO N2, ALONG N TO THE INTERSECTION WITH M19 (UMG UMGENI ROAD AND CONTINUE AS PER	ALONG MR93 AROUND THE NEWLANDS EXPRESS WAY, NTO AN UN-NAMED ROAD TO IREE ROAD, RIGHT INTO 3, ALONG MR93, INTO 2, LEFT INTO M21 OFF-RAMP, GENI ROAD), LEFT INTO M19,

	<b>transport</b> Department:         Transport         Province of KwaZulu-Natal	GAZETTE LGKZNG71-2018-JAN REGION: ALL
12.9	1.9 INANDA GLEBE/NAMIBIA/MASTEBHINI/NONHLANHLA'S PLACE FROM EMTSHEBHENI TAXI RANK ON M25/MR93, ALONG THE M25, F NEWLANDS EXPRESS WAY (P138), PASSING INANDA POLICE STATI LEFT INTO BHEKUZULU DRIVE, ALONG BHEKUZULU DRIVE, TURN I NAMIBIA AND RETURN TURNING TO BHEKUZULU DRIVE OR TURNIN PASSING THE FIRST LEFT, TURNING LEFT JUST BEFORE ETHEMBE UNTIL THE T-JUNCTION WITH BHEKUZULU DRIVE, TURN LEFT INTO P138 AND PROCEED TO TAXI RANK IN EMTSHEBHENI ON M25/MR93	ON-(INTO EMASTEBHISINI OR TURN LEFT INTO A ROAD LEADING TO NG LEFT INTO ITHENDE DRIVE ENI BUTCHERY, ALONG THIS ROAD D BHEKUZULU DRIVE, RIGHT INTO
12.10	2. EMTSHEBHENI TO UMHLANGA ROCKS FROM EMTSHEBHENI TAXI RANK ON M25/MR93, ALONG MR93, INTO ALONG THE M25, LEFT INTO THE N2, ALONG THE N2, LEFT INTO AN INTO THE M41, ALONG THE M41, LEFT INTO AN OFF-RAMP TO UMH UMHLANGA ROCKS DRIVE, INTO LIGHTHOUSE ROAD, LEFT INTO TA TAXI RANK ON TANAGER WAY.	I OFF-RAMP TO THE M41, RIGHT ILANGA ROCKS DRIVE, LEFT INTO
12.11	ROUTE 4 FROM ANY OF THE ABOVE ROUTES IN 1 TO DURBAN : VIA SPHAGH INTO MR93, ALONG MR93, INTO KWAMASHU HIGHWAY (M25), ALON ALONG THE N2, LEFT INTO THE N3 ON RAMP, ALONG THE N3, INTO CENTENARY ROAD AND PROCEED TO CENTENARY ROAD TAXI RAN INTO SOLDIERS WAY AND PROCEED TO SOLDIERS WAY TAXI RAN	IG M25 TURN RIGHT INTO THE N2, OLD DUTCH ROAD – (LEFT INTO NK) OR (INTO ALICE STREET, RIGHT
	RETURN ROUTES: 4.1.FROM CENTENARY ROAD TAXI RANK RETURN TO WESTERN FREEWAY, M3 AND RETURN TO STARTING POINT ALONG THE SAME ROUTE IN REVERSE. 4.2.FROM SOLDIERS WAY TAXI RANK INTO PINE STREET AND PROCEED TO THE WESTERN FREEWAY(N3)AND RETURN TO THE STARTING POINT AS IN 4.1.	
	5.FROM ANY OF THE ABOVE STARTING POINTS TO DURBAN : VIA NORTH COAST ROAD: INTO MR93, ALONG THE MR93, INTO KWAMASHU HIGHWAY (M25), ALONG M25, INTO NORTH COAST ROAD, INTO UMGENI ROAD AND CONTINUE AS PER (1.4) OR (1.5) ABOVE.	

		<b>transport</b> Department: Transport Province of KwaZulu-Natal	GAZETTE LGKZNG71-2018-JAN REGION: ALL
12.12	ROUTE 2		
	2. EMTSI	HEBHENI TO UMHLANGA ROCKS	
	Highway ( ramp to th Umhlanga	Emtshebheni Taxi Rank on M25/MR93, along MR93, into KwaMashu M25), along the M25, left into the N2, along the N2, left into an off- ie M41, right into the M41, along the M41, left into an off-ramp to a Rocks Drive, left into Umhlanga Rocks Drive, into Lighthouse into Tanager Way to the approved Taxi Rank in Tanager Way.	
	RETURN I UMHLANG	ROUTE: GA ROCKS TO EMTSHEBHENI	
	Lighthouse left into the	an approved Taxi Rank in Tanager Way, along Tanager Way, right into Lag Road, into Umhlanga Rocks Drive, ALTERNATE 1 : right into the on-ramp N2, along the N2, left into the off-ramp to KwaMashu Highway (M25), right , into MR93, and proceed to Emtshebheni Taxi Rank on M25/MR93.	to the M41, along the M41,
		TE 2 : Rocks Drive, right into Blackburn Road, right into North Coast Road, into K M25, into MR93 and proceed to Emtshebheni Taxi Rank on M25/MR93.	waMashu Highway (M25),
		ΓΙΟΝ down of passengers on Umhlanga Rocks Drive and Blackburn Road on ret ff only on forward leg.	urn leg, passengers to be
12.13	1.10 PUTC	CO DEPORT TO DURBAN VIA MSHAYAZAFE	
	(OLD CAS	TSHEBHENI TAXI RANK ON M25/MR93, ALONG M25, TURN RIGHT INT SIM STORE), PROCEED ALONG THAT ROAD, TURNING RIGHT BEFOR HE NARROW ROAD AND RETURN TURNING RIGHT INTO M25 AND PRO VE.	E DEPORT, PROCEED
12.14	1.11 PUTC	CO DEPORT/SPORTS GROUND/SAWOTI	
	MEMEORI PUTCO DI PASSING	TSHEBHENI TAXI RANK ON M25/MR93, ALONG M25, PASSING SHEME IAL/KwaMAWULA, TURN LEFT INTO A ROAD OPPOSITE THE ROAD LE. EPORT, ALONG THIS ROAD TURNING LEFT JUST AFTER THE SPORTS KwaSAWOTI, AT THE T-JUNCTION TURN RIGHT PROCEEDING UNTIL S WESTHAM DRIVE, TURN RIGHT PASSING THE SPORTS GROUND, T	ADING TO THE OLD S GROUND, CONTINEU THE T-JUNCTION WHICH
12.15	ROUTE 3		
	3. RETUR RANK	N ROUTES : DURBAN TO INANDA (EMTSHEBHENI TAXI	
	3.1. FROM	1 SOLDIERS WAY TAXI RANK :	
	ROAD, IN	TO FIELD STREET, INTO ALBERT STREET, INTO UMGENI ROAD (R102 TO KWAMASHU HIGHWAY (M25), INTO MR93 AND PROCEED TO EMTS NY OF THE STARTING POINTS MENTIONED IN THE FORWARD JOURI	HEBHENI TAXI RANK
	OR		
	ALONG TH	T INTO FIELD STREET, LEFT INTO LEOPOLD STREET, INTO CANNONC HE N3 (WEST BOUND ), INTO THE N2, ALONG THE N2, LEFT INTO KWA HE M25AND PROCEED AS IN (1.4.) ABOVE IN REVERSE TO THE STAR	AMASHU HIGHWAY (M25),

		<b>transport</b> Department: Transport Province of KwaZulu-Nata	1	GAZETTE LGKZNG71-2018-JAN REGION: ALL
12.16	3.3. FROM	I CENTENARY ROAD TAXI	RANK:	
	ROAD, INT EMTSHEB	TO NORTH COAST ROAD,	NTO ALICE STREET , LEFT INTO ALBER INTO KWAMASHU HIGHWAY (M25) INTO ANY OF THE STARTING POINTS MENTIC	M93, PROCEED TO
	OR			
	LEOF THE I KWAI	POLD STREET, INTO CANC N3 (WEST BOUND), INTO T	ONG MARKET ROAD, RIGHT INTO NGATE ROAD, INTO THE N3 ALONG THE N2 ALONG THE N2, LEFT INTO LONG THE M25 AND PROCEED A IN HE STARTING	
12.17	Into MR93		NG POINTS TO DURBAN:VIA NORTH CO/ asuh Highway (M25)along M25,into North C	

			<b>transport</b> Department: Transport Province of KwaZulu-Natal			GAZETTE LGKZNG71-2018-JAN REGION: ALL
1)	Ар	plication N	lumber: APP0095449	2)	Gazette Number: LG	KZNG71-2018-JAN
3)	ID As	NO. 59021	THUTHUKANIMATHULI TAXI	4)	Applicant Address: PO BOX906 UMKOMAAS 4170	
5)		isting Lice NO. 53010	nce Holder: F MZELEMU 65420082	6)	Existing Licence Hol 1827 KWAMAKHUTH AMANZIMTOTI KWAZULU-NATAL	
					4126	
7)		<b>pe of appli</b> ERATING	cation: DECEASED TRANSFER AND NEW LICENCE	8)	Operating Licence N	umber: LKNKZN0143162
9)	Ve	hicle Type	: MINIBUS TAXI	10)	1 X 9-16 (SEATED) +	0 (STANDING)
11)	Re	gion: NING	GIZMU 1			
12.1		From Mag Turn first ri (128), left Winklespru P197, righ Street Ran ALTERNA From Mag Ifracom Ra drop left N Amanzimto turn left OI M4/ Inkosi right M5/S	HENI TO DURBAN ROUTE abheni Taxi Rank Sidiya Highwayturn right pic ight P97 pick and drop, turn left R102 at Emak M4 Inkosi Albert Luthuli Freeway straight to B uit, turn left R603, turn right N2 freeway, turn M t turn P578 drop only, turn left to N2 (128), turn k 68. TIVE ROUTE abheni Taxi Rank right Sidiya Highway pick ar ailway Station, turn left R102 drop turn, left P97 2 freeway, turn right Adams Road AMANZIMT otil railway Station, proceed with R102 /Kingsv d Main Road, right Inwabi Road,Left Thomas I Albert Luthul, left Himalayas Road drop out or arnia Road becoming Umbilo Road,turn right G Brook Strreet Rank 68	ethe E rook S 14 Inko n left M drop 7 drop 7	bomvu, drop only.Ťurn treet. Rank 68. Proceed osi Albert Luthuli to Broc 14 Inkosi Albert Luthuli I o, turn right P197 pick an urn right R102 Kingswa toad straight to Prospee siphingo Rank.Back to I n right South right Sout	left P578 drop, turn right N2 d with R102 drop to ok Strret Rank68. From Freeway straight to brook nd drop, turn left D300 to id drop, right P578 or R603 y Road, turn around at cton Road becoming R102, N2 northbound, turn left to h Coast Road, turn left M7,
12.2		The routes becoming N2 northbo	HENI TO ISIPHINGO are same as to Durban but Isiphingo is the de Jeffels Road, left Jeffels Road, right Old Main bund, rurn right Joyner Road, Turn Left Prospe Inwabi Road, Road, Turn left Thomas lane to t	Road, ection I	left Inwabi Road, left Th Road becoming R102, t	nomas Lane to the Rank.or urn left Old Main Road,
12.3		From Mag	HENI TO UMKOMAAS abheni Taxi Rank turn left Sidiya Highway, turi Maclean Road, rank at Umkomaas Railway St			

			<b>transport</b> Department: Transport Province of KwaZulu-Natal		GAZETTE LGKZNG71-2018-JAN REGION: ALL		
1)	Арр	lication N	lumber: APP0095460	2)	Gazette Number: LGKZNG71-2018-JAN		
3)	ID N Ass	<b>IO</b> . 77103	M SIGWAZA 05207083 QADI-NYUSWA TAXI OWNERS N	4)	Applicant Address: A1294 MAJOLA ROAD MPUMALANGA 3699		
5)	ENT	Existing Licence Holder: UYANDA OKUHLE TRADING ENTERPRISE CC ID NO. 2005/07480223		6)	Existing Licence Holder Address: D 1524 UMLAZI UMLAZI 4031		
7)	Тур	e of appli	cation: NORMAL TRANSFER	8)	<b>Operating Licence Number:</b> LGKZN1503001014		
9)	Veh	icle Type	: MINIBUS	10)	1 X 13 (SEATED) + 0 (STANDING)		
11)	Reg	j <b>ion:</b> DUR	BAN WEST				
12.1	F	ROUTE 1: PINETOWN TO NYUSWA RESERVE VIA ASSEGAY, BOTHAS HILL, GILLITS, HILLCREST, HILLDENE, KLOOF, MAYTIME, WESTERN PARK, VALLEY TRUST, MNATHA, SCHOTCHVILLE, MATHEBETHU, MAMNQOBA					
12.2	2 F	PINETOW	N TO NYUSWA RESERVE VIA MABEDLANE	E, NGC	NGOZI, EZITHOLENI, MKHIZWANA, SDANGENI		

		<b>transport</b> Department: Transport Province of KwaZulu-Natal		GAZETTE LGKZNG71-2018-JAN REGION: ALL	
1)	Application	Number: APP0095463	2)	Gazette Number: LGKZNG71-2018-JAN	
3)	ID NO. 2017	□ OSISI MARINE 7/427602/07 n: NOT AVAILABLE	4)	Applicant Address: P O BOX 24131 BLUFF KWAZULU NATAL 4036	
5)	Existing Licence Holder: NOT APPLICABLE ID NO. NOT APPLICABLE		6)	Existing Licence Holder Address: NOT APPLICABLE	
7)	Type of app	lication: NEW OPERATING LICENCE	8)	Operating Licence Number: NOTAVAILABLE	
9)	Vehicle Typ	e: OTHER	10)	1 X 13 (SEATED) + 0 (STANDING)	
11)	Region: DU	RBAN CENTRAL			
12.1	CHARTER SERVICE AND THEIR PERSONAL EFFECTS:				
	-	SUSAN PLACE BLUFF TO PRE ARRANGE LU NATAL AND RETURN.	ED PICK I	JP POINTS WITHIN THE PROVINCE OF	

		transport         Department:         Transport         Province of KwaZulu-Natal			GAZETTE LGKZNG71-2018-JAN REGION: ALL
1)	Application	Number: APP0095468	2)	Gazette Number: LG	KZNG71-2018-JAN
3)	ID NO. 201	□ OSISI MARINE 7/42760/07 n: NOT AVAILABLE	4)	Applicant Address: P O BOX 21431 BLUFF 4036	
5)		Cence Holder: NOT APPLICABLE APPLICABLE	6)	Existing Licence Hol NOT APPLICABLE	lder Address:
7)	Type of ap	plication: NEW OPERATING LICENCE	8)	Operating Licence N	umber: NOTAVAILABLE
9)	Vehicle Ty	be: OTHER	10)	1 X 13 (SEATED) + 0	(STANDING)
11)	Region: Dl	JRBAN CENTRAL			
12.1	<ol> <li>CHARTER SERVICE AND THEIR PERSONAL EFFECTS:</li> <li>1 SUSAN PLACE BLUFF TO PRE ARRANGED PICK UP POINTS WITHIN THE PROVINCE OF KWAZULU NATAL AND FROM SUCH POINTS TO PRE ARRANGED DESTINATIONS WITHIN THE PROVINCE OF KWAZULU NATAL.</li> </ol>				
12.2	FROM 1	ER SERVICE AND THEIR PERSONAL EFFE SUSAN PLACE BLUFF TO PRE ARRANGEI LU NATAL AND RETURN.		JP POINTS WITHIN TH	IE PROVINCE OF

		<b>transport</b> Department: Transport Province of KwaZulu-Natal		GAZETTE LGKZNG71-2018-JAN REGION: ALL		
1)	Application N	Number: APP0095470	2)	Gazette Number: LGKZNG71-2018-JAN		
3)	Applicant: R' ID NO. 70111 Association:	V DLAMINI 65301086 VRYHEID TAXI ASSOCIATION	4)	<b>Applicant Address:</b> P O BOX 1206 VRYHEID		
				3100		
5)	Existing Lice ID NO. NOT A	nce Holder: NOT APPLICABLE APPLICABLE	6)	Existing Licence Holder Address: NOT APPLICABLE		
7)	Type of appli	cation: NEW OPERATING LICENCE	8)	Operating Licence Number: LKNKZN016187		
9) 11)		: MINIBUS TAXI ULAND	10)	1 X 9-16 (SEATED) + 0 (STANDING)		
12.1	From Raily Laingsnek past Stand M2 West,t Return as TARIFFS:	Street, left into Joubert Street, then right again	n into bassin	ch Street, into R34 and turn right into N11 into Pienaar Street, in Volkrust, then continue with R23 g Balfour to join N3 passing Heidelberg turn left to s Street,Taxi Rank in Johannesburg.		
	Bus Stops 2.On the In Durban St 3.On the re 4.Entry or must be su 5.Without 88 (2)(B) c such agree 6. Rank Pe Pongola. 7.Picking u	gers may be picked up and / or set down only n Bound Trip Durban, no passengers may be p ation Taxi Rank. eturn trip to Vryheid, no passengers may be se Ranking on private property is not permitted w upplied to the board. having entered into an agreement with other o of Act 22 of 2000, the picking up or setting dow ement must be supplied to the Board.	bicked et dow ithout perato n of p or: Du ed at F	written permission of the landlord, a copy of which or on a common route, as contemplated by Section assengers on such route is not permitted. A copy of urban, Johannesburg, Empangeni, Newcastle and Ranks and Authorised Taxi Stops.		
12.3	<ul> <li>ROUTE 18</li> <li>VRYHEID PLAZA TAXI RANK TO NQUTHU From Vryheid Taxi Rank into Church Street and join R34, continue with the same Road and turn left at Bloodrivinto P54, continue with the same Road and turn left into Nquthu Taxi Rank.</li> <li>RETURN JOURNEY: SAME AS FORWAR JOURNEY. From Vryheid Plaza Taxi Rank into Church Street then turn left into East Street and join R34 continue with the same Road and turn right into P463 continue with the same Road into Emondlo and continue pass Mondlo and turn left into P54 continue with the same Road and turn left into Nquthu Taxi Rank.</li> <li>RETURN JOURNEY SAME AS FORWARD JOURNEY.</li> </ul>					
	From Vryh Dundee jo until reach			4 with become R33 continue with same Road pass d and join N11 and continue with the same Road		



Department: Transport Province of KwaZulu-Natal

### **GAZETTE** LGKZNG71-2018-JAN REGION: ALL

### 12.5 ROUTE 20

VRYHEID PLAZA RANK TO NKANDLA From Vryheid Plaza Taxi Rank into Church Street, and join R34, continue with the same Road and turn left into P54 at Bloodriver, continue with the same Road pass Nquthu continue with the same Road and turn right into Fort Luwis, continue with the same Road until Nkandla Taxi Rank.

RETURN JOURNEY: SAME AS FORWARD JOURNEY.

	T	ransport Pepartment: ransport rovince of KwaZulu-Natal		GAZETTE LGKZNG71-2018-JAN REGION: ALL
1)	Application Nu	mber: APP0095472	2)	Gazette Number: LGKZNG71-2018-JAN
3)	Applicant: HA I ID NO. 7104130 Association: S		4)	Applicant Address: P.O. BOX 677 WARTBURG KWA ZULU NATAL
5)	Existing Licent ID NO. NOT AP	e Holder: NOT APPLICABLE PLICABLE	6)	3233 Existing Licence Holder Address: NOT APPLICABLE
7)	Type of applica	tion: NEW OPERATING LICENCE	8)	<b>Operating Licence Number:</b> LGKZN0403000431
9)	Vehicle Type: N	/INIBUS	10)	1 X 15 (SEATED) + 0 (STANDING)
11)	Region: UMGU			
12.1	INTO MILL F MARKET ST RIGHT INTC ST RANK NO	RD, LEFT INTO R614, LEFT INTO R33 INTO RANK DROP OFF AT MARKET RANK, LE BERG ST TO CHURCH ST RANK NO 5 B	O OLD FT IN ELOW	E: FROM APPROVED TAXI RANK AT WARTBURG O GREYTOWN RD, INTO CHURCH ST, LEFT INTO TO LONG MARKET ST, LEFT INTO RETIEF ST, V EAST ST. INBOUND ROUTE: FROM CHURCH REYTOWN RD, INTO R33 RIGHT INTO R614 TO
12.2	SWAYIMAN	E TO DURBAN VIA HAMMERSDALE AND I	PINET	FOWN.
	(MR1-3), RIC PASSENGE TAKE PINET INTO HILL S PICKING UF LEFT INTO I APPROVED	GHT INTO R 103 INTO KELLY RD TO APPF RS. NO PICKING UP AT HAMMERSDALE. TOWN / WESTMEAD OFF RAMP, LEFT INT IT, LEFT INTO LINK RD TO APPROVED TA AT PINETOWN. INTO CHAPEL ST, RIGHT M4, RIGHT INTO MARKET RD, RIGHT INTO RANK IN DURBAN, LANCERS RD RANK.	ROVE RET TO OL XI RA T INTO O UNI	NE, LEFT INTO P423 LEFT INTO NAGEL DAM RD D TAXI RANK AT HAMMERSDALE DROP OFF "URN TO R 103 RIGHT ONTO N3, LEFT AT M13 .D MAIN RD, RIGHT INTO MOODIE ST, RIGHT ANK AT PINETOWN. DROP OFF ONLY NO O CROMPTON ST, LEFT INTO M13, INTO N3, IVERSITY AVE, RIGHT INTO LANCERS RD TO
	NORTHBOU INTO P423		IT INT	D WARWICK AVE, LEFT ONTO N3 FO R 103, LEFT INTO NAGEL DAM RD, RIGHT ROP OFF ON ROADS D1017, D457, D 1019 AND
	ALTERNATI	VE INBOUND ROUTE:		
	RAMP AT G		D R33	K AVE INTO N3 NORTHBOUND, TAKE OFF RIGHT INTO R614 RIGHT INTO WINDYHILL RD NE.
12.3	WARTBURG	TO GREYTOWN.		
	NOODSBUR	FROM: APPROVED TAXI RANK IN WART G RD, LEFT INTO KHAMANZI RD, RIGHT TAXI RANK IN GREYTOWN.		G INTO MILL RD, RIGHT INTO R614, RIGHT INTO R33, RIGHT ONTO SERGEANT ST, TO
		DODSBURG RD, INTO D681, INTO R614, I		INTO SERGEANT ST INTO R 33 INTO KHAMANZI MILL RD TO APPROVED TAXI RANK IN
12.4	SWAYIMAN	E TO PIETERMARITZBURG.		
	INTO R33 IN BERG ST TO	ITO GREYTOWN RD, INTO CHURCH STR D CHURCH ST RANK NO.5.	EET, <sup>-</sup>	VAYIMANE INTO P423, LEFT INTO R614, LEFT TURN RIGHT INTO RETIEF ST, RIGHT INTO
		OUTE: FROM CHURCH ST RANK NO 5 IN 33 RIGHT INTO R614 INTO P423 TO APPR		AST ST, INTO CHURCH ST, INTO GREYTOWN D TAXI RANK AT SWAYIMANE.

	<b>transport</b> Department:         Transport         Province of KwaZulu-Natal	<b>GAZETTE</b> LGKZNG71-2018-JAN REGION: ALL
12.5	WARTBURG TO NEW HANOVER	
	OUTBOUND ROUTE: FROM APPROVED TAXI RANK AT WARTBURG INTO RIGHT INTO SCHROEDER'S RD, LEFT INTO R 33 LEFT TO APPROVED TA	
	INBOUND ROUTE: FROM APPROVED TAXI RANK AT NEW HANOVER INTO INTO R 614, INTO MILL RD TO APPROVED TAXI RANK AT WARTBURG.	OR 33 INTO SCHROEDER RD
12.6	WARTBURG TO DALTON.	
	FROM APPROVED TAXI RANK IN WARTBURG INTO MILL RD, RIGHT INTO NOODSBURG RD LEFT INTO DALTON TO APPROVED TAXI RANK AT DAL	
	INBOUND ROUTE.	
	FROM APPROVED TAXI RANK AT DALTON, INTO NOODSBURG RD INTO I TO APPROVED TAXI RANK AT WARTBURG.	0681INTO R614 INTO MILL RD

		Department: Transport Province of KwaZulu-Natal		GAZETTE LGKZNG71-2018-JAN REGION: ALL
1)	Applicatio	n Number: APP0095481	2)	Gazette Number: LGKZNG71-2018-JAN
	ID NO. 650	M SITHOLE 05125589087 0n: MAHLABATHINI-ULUNDI TRANS. TION	4)	Applicant Address: PO BOX 922 ULUNDI 3838
		icence Holder: VP DUBE 06295562089	6)	Existing Licence Holder Address: PO BOX 7394 ULUNDI
				3838
7)	Type of ap	plication: NORMAL TRANSFER	8)	Operating Licence Number: LGKZN0803000916
9)	Vehicle Ty	pe: MINIBUS	10)	1 X 14 (SEATED) + 0 (STANDING)
11)	Region: Z	JLULAND		
12.1	ALONG DURBA TURN I STAMF UMHLA JUNCT	R66 UNTIL JOINING DOKODWENI RAM F N, TURN LEFT INTO ALICE STREET AND RIGHT INTO OSBORNE TAXI RANK (DURE ORT HILL ROAD AND TURN RIGHT INTO NGA RIDGE INTO N2 NORTH OR PROCE ION. RETURN TO ULUNDI PLAZA TAXI RA	PLAZA STR OFF-LOAD BAN STATIO ARGYLE S ED WITH M	GO ROAD AND JOIN R66, PROCEED LEFT RAIGHT INTO N3. PROCEED ALONG N3 UNTIL D, TURN RIGHT UMNGENI ROAD (R102) AND ON) OFF-LOAD AND LOAD, PROCEED WITH STREET (M4) NORTH COAST, TURN LEFT INTO M4 NORTH AND JOIN N2 NORTH AT BALLITO G THE SAME ROUTE.
12.2	ULUNE	I TO EMPANGENI		
	HIGHW	AY (R66) AND JOIN R34 AND TURN INTO	<b>BIYELA ST</b>	GO ROAD AND PROCEED TO KIND DINIZULU TREET TO OK TAXI RANK, OFFLOADING AND AD AND OFF-LOAD. RETURN TO ULUNDI PLAZA
12.3	ULUND	I TO MELMOTH		
	HIGHW		MELMOTH,	GO ROAD AND PROCEED TO KIND DINIZULU , TURN LEFT INTO VICTORIA STREET INTO RANK USING THE SAME ROUTE.
12.4	ULUND	I TO VRYHEID		
	HIGHW CHURC CRESC	'AY (R66). TURN LEFT INTO R34 AND PROCH STREET INTO VRYHEID PLAZA TAXI R	OCEED AL ANK, OFF-	GO ROAD AND PROCEED TO KIND DINIZULU ONG THE ROAD INTO VRYHEID AND JOIN LOAD AND LOAD. PROCEED TO STRETCH TAXI RANK. RETURN TO ULUNDI PLAZA TAXI
12.5	ULUND	I TO MANDINI		
	FROM ULUNDI PLAZA TAXI RANK JOIN PRINCESS MAGOGO ROAD AND JOIN R66, PROCEED UNTIL JOINING R102 AND TURN RIGHT PASSING GINGINDLOVU, TURN RIGHT INTO MANDINI ROAD AND PROCEED TO MANDINI PLAZA TAXI RANK. RETURN TO ULUNDI PLAZA TAXI RANK USING THE SAME ROUTE.			
12.6	ULUND	I TO NKANDLA		
	FROM ULUNDI PLAZA TAXI RANK JOIN PRINCESS MAGOGO ROAD AND JOIN R66 NORTH. TURN LEFT INTO NKANDLA ROAD AND PROCEED TO NKANDLA TAXI R/ LOAD. RETURN TO ULUNDI PLAZA TAXI RANK USING THE SAME ROUTE.			D TO NKANDLA TAXI RANK, OFF-LOAD AND
12.7	ULUND	I TO NQUTHU VAI BABANANGO		
	TO BAE	BANANGO, OFF-LOAD AT BABANANGO TA	AXI RANK.	GO ROAD AND JOIN R66 SOUTH AND JOIN R68 PROCEED ALONG R68 TO NQUTHU TAXI PLAZA TAXI RANK USING THE SAME ROUTE.

			transp Department Transport Province of					GAZETTE LGKZNG71-2018-JAN REGION: ALL
1)	Ар	plication I	Number: APP	0095512		2)	Gazette Number: LG	KZNG71-2018-JAN
3)	Ъ		76010086	AXI OWNER	S ASSOCIATIO	<b>4)</b> N	Applicant Address: P.O BOX 1642 KOKSTAD KWAZULU-NATAL	
5)			ence Holder: I APPLICABLE	NOT APPLIC	ABLE	6)	4700 Existing Licence Hol NOT APPLICABLE	lder Address:
7)	Ту	pe of appl	ication: NEW	OPERATING	G LICENCE	8)	Operating Licence N	umber: LKNKZN0131473
9) 11)		hicle Type gion: SISC	: MINIBUS TA ONKE	AXI		10)	1 X 9-16 (SEATED) +	0 (STANDING)
12.1		HOPE ST ROAD IN QUMBU, I STREET 1	REET, REJOI MOUNT AYLI N2 TO TSOLC	N R56 TO N2 FF TAXI RAN N2 UMTATA IK IN UMTAT	2 DROP AND P NK, JOIN R56 T	ASS PAKA O MOUNT ADERIA S	DE STATION N2 TUR FRERE TAXI RANK A TREET TO YOLK	GROOM STREET JOIN N OFF TO NTSIZWE IT MAIN ROAD, N2 TO
12.2		STREET 1	FURN TO R56	DROP AND		VILLE R56	TO MAIN STREET TA	ER STREET, JOIN HOPE XI RANK IN MATATIELE
12.3		HOPE ST	REET, REJOI	N R56 TO N2	2 DROP AND P	ASS R61 F		GROOM STREET, JOIN RN MAGUSHENI R61 TO FAD.
12.4		TO N2 DR	OP AND PAS	S PAKADE F	R61 TO FLAGS	TAFF TAX	N STREET, JOIN HOP I RANK IN MAIN STRE ETURN SAME ROUTE	
12.5		HOPE ST	REET R56 RE DROP AT TAX	JOIN R56 TO	O N2 DROP AN	D PASS P FF PUTHI		
12.6		STREET F ALEXAND TAXI RAN	REJOIN R56 [ RA STREET /	DROP AND P ROAD TO F	PASS UMZIMŔU RENCH ROAD	JLU, IXOP TO EDEN	STREET, GROOM ST D, RICHMOND, THOR DALE ROAD/R103/M7 IE ROUTE TO KOKST	NVILLE, JOIN 70 TO STATION ROAD
12.7		FRANKLIN M70/ EDE	N TO SWART	BÈRG JOIN F D TO STATIC	R617 DROP ÁN	ID PASS L	INDERBERG R617 BU	4 DROP AND PASS R617 ILWER AND BOSTON JOIN IRG AND ON RETURN

		<b>transpo</b> Department: Transport <b>Province of K</b>					GAZETTI LGKZNG71-2018- REGION: ALL	
12.8	HOPE ST UMLAAS	REET REJOIN F ROAD TO N3 JO MCOYI RANK I	R56 TO UMZIM DIN R103 TO N	IKULU DŔOP / ITSIMBINI RO/	AND PASS IXOF AD TO GEORGI	PO, RICHMON EDALE/ OLD I	DOM STREET AND ID, THORNVILLE, J MAIN ROAD MEYIW SAME ROUTE TO	OIN
12.9	HOPE ST		Š, INTO N2 (DF	ROP OF PASS	ENGERS), PAS	S PAKADE ST	OOM STREET, ANI IATION INTO NTSIZ AD.	
12.10	HOPE ST UMLAAS BEREA TA	REET, JOIN R56 ROAD TO N3 TO AXI RANK IN DU	DROP AND F D GREY/ BRO/ JRBAN. ON RE	PASS UMZIMK AD STREET TO ETURN FROM	ULU, IXOPO, R O SMITH STREI BEREA TAXI R	ICHMOND AN ET TO M4 TO ANK TO THE	OOM STREET, ANI ID THORNVILLE JC BROOK STREET II ATRE LANE, JOIN V COKSTAD IN REVEE	DIN NTO VEST
12.11	FROM DC TO UMZIN COMMER WARDEN	MKULU DROP A CIAL ROAD IN I TO R103 TO R 547 TO EMBALI	(KOKSTAD TA ND PASS IXO PIETERMARIT 546 VREDE, PI	XI RANK) REJ PO, RICHMON ZBURG, JOIN ERDEKOP TO	OIN MAIN STRI ID, THORNVILL N3 DROP AND STANDERTON	EET, JOIN HC E JOIN ALEX PASS HOWIG THROUGH R	PPE STREET, REJO ANDRA ROAD TO CK, HARRISMITH, 50/R546/R547/R25 BY THE SAME ROL	AND
12.12	SWARTB DROP AN ALBERTC PARK ST	ERG AND JOIN ID PASS MOOI I NN, JOIN M2 TO	R617 TO UND RIVER, HARRI RISSIK STREI ENG, AND ON	ERBERG, BUL SMITH, WARD ET, INTO DE V I RETURN JOI	WER, BOSTON EN, VILLERS, H ILLERS STREE	I, MPOPHOM HEILDBERG, T TO JOHAN	VIA FRANKLIN, ENI, JOIN N3 AT HO BOKSBURG, SPRU NESBURG TAXI RA M2 HIGHWAY TO I	IT, NK AT
12.13	R56 TO U PIETERM VILLERS, BREE STI	MZIMKULU, IXC ARITZBURG, JC HIELDELBERG REET TO WANE	DPO, RICHMO DIN N3 DROP / , BOKSBURG, DERERS STRE	ND JOIN R617 AND PASS HC SPRUIT AND ET TO PARK	JOIN ALEXANI WICK, MOOI R ALBERTON ST STATION TAXI	DRA ROAD TO IVER, HARRIS REET JOIN M RANK. ON RE	REET, HOPE STRE D COMMERCIAL RO SMITH, WARDEN, 2 TO RISSIK STRE TURN JOIN WOLM AD IN REVERSE.	DAD IN ET TO
12.14	SWARTBI DROP AN N11 DROI ALONG R JOIN N17 BREE STI	ERG, DROP AN D PASS MOOIF P AND PASS LA 23/ R546/R547/I DROP AND PA REET TO WAND JOIN WOLMAR/	D PASS UNDE RIVER, ESTCO DYSMITH, DA R50 AND ALOI SS DEVON, SI DERERS STRE	ERBURG, BULY DURT, JOIN N1 NHAUSER, NI NG R546 DRO PRINGS, BRAH EET TO PARK S	WER, BOSTON, 1 TO LADYSMI EWCASTLE, VC P AND PASS EI (PAN, GERMIS STATION TAXI	MPOPHOME IH THROUGH ILKRUST, JOI MBALENHLE ION TO M2 T RANK IN JOH	TO FRANKLIN, TO NI, JOIN N3 AT HO I MAIN STREET RE N R23 TO STANDE SECUNDA TO LEAI O RISSIK STREET ANNESBURG AND //E ROUTE TO KOP	Join Rton Ndra, To On
12.15	FRANKLIN HOWICK SENEKAL	N TO SWARTBL DROP AND MO . TO R70 DROP IN FREE STATI	ÌRG, JOIN R61 OI RIVER, EST AND PASS VE	17 VIA UŃDER ICOURT TO H ENTERSBURG	BURG, BULWE ARRISMITH JO HENNEMMAN	R, BISTON, M IN N5 DROP / TO THABON	DROP AND PASS POPHOMENI JOIN AND PASS BETHLE G MOTHUSI TAXI R TO KOKSTAD IN	HEM,

		<b>transport</b> Department: Transport <b>Province of KwaZulu-Natal</b>		<b>GAZETTE</b> LGKZNG71-2018-JAN REGION: ALL
12.16	16. LOCAL R	OUTES :		
	BONGWE	INI LOCATION ROUTE:		
	MAKAE R TOAD, IN	TO JULY ROAD, /ELA LANE, INTO NKOYNA ROA	, INTO MATHE STREET, INTO MASIN	NYANE ROAD, INTO MOYANA
12.17	PAKADE FROM KC	STATION, JOIN R61 TO FORT I	STREET ALONG MAIN STREET, HOP DONALD AND RETURN ALONG THE S IREET, JOIN MAIN STREET, JOIN R3 AD.	SAME ROUTE TO KOKSTAD.
12.18			IREET JOIN MAIN STREET JOIN R56 DN RETURN SAME ROUTE TO KOKS	
12.19		OKSTAD TAXI RANK DOWER S IK AND ON RETURN SAME RO	IREET JOIN MAIN STREET TO HOPE UTE TO KOKSTAD.	E STREET TO R56 TO PAKKIES
12.20		OKSTAD TAXI RANK DOWER S ALONG THE SAME ROUTE TO	IREET JOIN HOPE STREET TO R56 <sup>-</sup> KOKSTAD	TO NTSIKENI TAXI RANK AND
12.21	ROUTE 2 KOKSTAE	1 D TO UMZIMKULU		
		OWER STREET (KOKSTAD TAX MKULU TAXI RANK AND BACK	I RANK)MAIN STREET,GROOM STRI SAME ROUTE TO KOKSTAD.	EET HOPE STREET JOIN R56
12.22	ROUTE 2	3		
	KOKSTAD	D TO FLAGSTAFF		
	N2,DROP		TO GROOM STREET JOIN HOPE STR S R61 PAKADE STATION JOIN R61,P. ME ROUTE TO KOKSTAD.	
12.23	FROM DO OFF PASS STATION	D TO MT FLETCHER DWER STREET,MAIN STREET, SWNGERS AND PASS CERDA	IOIN BARKER STREET, JOIN HOPE S /ILLE R56 TO MAIN STREET, DROP C IN STREET TO R56 TO MAIN STREE	OFF PASSENGERS AND PASS
12.24	FROM DC	D TO CEDARVILLE DWER STREET,JOIN MAIN STR	EET,JOIN BARKER STREET,JOIN HO TAXI AND BACK SAME ROUTE TO KO	
12.25	FROM DC N2,DROP	D TO MT FRERE OWER STREET,MAIN STREET,T	FURN TO GROOM STREET, JOIN HOP KADE STATION N2 TO MT AYLIFF, JO KSTAD.	

	<b>transport</b> Department:         Transport         Province of KwaZulu-Natal	GAZETTE LGKZNG71-2018-JAN REGION: ALL
12.26	ROUTE 26 KOKSTAD TO HARDING FROM DOWER STREET,MAIN STREET,TURN TO GROOM STREET,JOIN HOPE STAFFORD'S POST,JOIN N2 TO HARDING RANK IN MAIN STREET AND ON RE KOKSTAD.	
12.27	ROUTE 27 KOKSTAD TO PORT SHEPSTONE FROM DOWER STREET,MAIN STREET,TURN TO GROOM STREET,JOIN HOPE STAFFORD'S POST,JOIN N2,DROP OFF PASSENGERS AND PASS HARDING,P MARBURG TO POST SHEPSTONE AND BACK SAME ROUTE TO KOKSTAD.	
12.28	ROUTE 29 KOKSTAD TO SWARTBERG FROM DOWER STREET,MAIN STREET,JOIN R394,DROP OFF PASSENGERS A PASSENGERS AND PASS FRANKLIN TO SWARTBERG TAXI RANK AND BACK KOKSTAD.	
12.29	ROUTE 30 KOKSTAD TO TIGER HOEK FROM DOWER STREET,MAIN STREET,JOIN GROOM STREET,REJOIN HOPE S TO SINGISI ROAD,DROP OFF PASSENGERS AND PASS NGWINJINI TO TIGERI BACK SAME ROUTE TO KOKSTAD.	
12.30	ROUTE 31 KOKSTAD TO NGWINJINI FROM DOWER STREET,MAIN STREET,REJOIN HOPE STREET TO R56,TURN L NGWINJINI TAXI RANK AND BACK SAME ROUTE TO KOKSTAD	EFT TO SINGISI ROAD TO
12.31	ROUTE 28 KOKSTAD TO CARLTONVILLE FROM DOWER STREET,MAIN STREET JOIN R394 TO FRANKLIN TO SWARTBE PASSENGERS AND PASS UNDERBERG, BULWER,BOSTON,MPHOPHOMENI,JØ OFF PASSENGERS AND PASS MOOI RIVER,ESTCOURT,PASS DEVON,SPRING TO M2 TO RISSIK STREET TO BREE STREET TO WANDERERS STREET TO PA IN JOHANNESBURG TO KRUGERSDORP TO WESTONORIA,BEKKERSDALE TO RANK AND BACK THE SAME ROUTE TO JOHANNESBURG AND JOIN WOLMAR HIGHWAY TO N3 AND N3 AND SAME ROUTE TO KOKSTAD	OIN N3 AT HOWICK DROP GS,BRAKPAN,GERMISTON ARK STATION TAXI RANK O CARLTONVILLE TAXI

			transpor Department: Transport Province of Kwa					GAZETTE LGKZNG71-2018-JAN REGION: ALL
1) 3)	Ap ID	plicant: TF NO. 94071	25145084	5516 I OWNERS ASSOC	CIATION	2) 4)	Gazette Number: LG Applicant Address: PO BOX 16 INCHANGA KWA ZULU NATAL 3670	KZNG71-2018-JAN
5)		isting Lice NO. 61041	nce Holder: M Th 70314086	IUSI		6)	Existing Licence Hol P.O. BOX 115 INANDA, DURBAN KWA ZULU NATAL KWA-ZULU NATAL 4031	der Address:
7)	Ту	pe of appli	cation: NORMAL	TRANSFER		8)	Operating Licence N	umber: LKNKZN018916
	Re	• •	: NOT AVAILABL BAN WEST	Ξ		10)	1 X 15 (SEATED) + 0	(STANDING)
12.1		CONDITI	ONS:					
				PICKED UP AND/C LUDE BUS STOPS		OWN	ONLY AT DESIGNATE	ED TAXI RANK OR TAXI
								NO PASSENGERS MAY THE DESTINATION TAXI
		3. ON THE OR M13	ERETURN TRIP	O FREDVILLE, NO	D PASSEI	NGER	S MAY BE SET DOWN	I UNTIL LEAVING THE N3
				-	-	-	ERMITTED WITHOUT ED TO THE BOARD.	WRITTEN PERMISSION
		ROUTE, A DOWN OF	S CONTEMPLAT	ED BY SECTION 8	38(2)(B) O	F ACT	H OTHER OPERATOF 22 OF 2000, THE PIC TTED. A COPY OF SU	RS ON A COMMON KING UP OR SETTING CH AGREEMENT MUST
		ACCOMO	DATED IN THE D		EA MAY O		ONLY THE TAXIS TH Y THE RANK, EXCES	AT CAN BE S VEHICLES MUST HOLD
		MUNICIPA		RTICULAR MAJOR			PRODUCED IN RESP CITIES SUCH AS PINE	ECT OF ALL RANKS IN ETOWN,
		HAS BEEN SHOULD I DUE TO IT THE BOAN	N APPROVED AN T TRANSPIRE TH THAVING BEEN A RD OR AS A RES	D ALLOCATED IN HAT THE ROUTE ( APPROVED BASE	Good F Dr Port D on Inc R. In Suc	AITH A ION TI CORRE	AND THAT SUCH ROL HEREOF WILL, OR HA ECT OR FALSE INFOR	THE CONDITION THAT IT TE WILL BE INVALID AS CAUSED CONFLICT MATION SUPPLIED TO FING LICENCE MUST BE
				G DOWN OF PASS ECIFICALLY FORE		S ON 1	THE N3 AND / OR NEA	AR THE PAVILLION
		-	EHICLE MUST BI INSURANCE	E COVERED BY M	OTOR VE	EHICLE	E INSURANCE AS WE	LL AS PERSONAL

		<b>transport</b> Department: Transport Province of KwaZulu-Natal	I	<b>GAZETTE</b> LGKZNG71-2018-JAN REGION: ALL
12.2	FREDVILL ROUTE 1 1. FREDV From Fred	ILLE INCHANGA TO CATO F dville Taxi Rank turn right into	RIDGE ABATTOIR P1-3/R103 turn right into P423/ Eddie Ha along the same route to Fredville in rever	
12.3	From Fred passenger along P1, Church St proceed to Street, left	ILLE INCHANGA TO PIETER dville Taxi Rank, turn right into rs, right into N3, right into P41 rejoin N3 at Umlaas Road tow reet, right into East Street, left to the Taxi Rank at corner of Bo	P1-3 / R103 pass Radnor Caltex Filling S 8, right into P1-3, turn around at Campero vards Pietermaritzburg. From the N3 turn to Pietermaritz Street, right into Pine S erg and Retief Street and return into and a to to on – ramp into and along the N3 too	down Magistrate Court proceed left into Old Greytown Road/ treet, right into Berg Street and along Berg Street, right into East
12.4	From Fred	/ILLE INCHANGA TO HAMM/ dville Taxi Rank, turn right into ammarsdale, turn left into Kel	ARSDALE P1-3, turn left into P245, turn right into P3 ly Road and rank Outside Bee Gee and re	
12.5	4.1.From F Road drop into Hillcre 4.2 From F Botha's Hi	ILLE INCHANGA TO HILLCR Fredville Taxi Rank, turn right oping passengers, right into Ol est Taxi Rank and return along Fredville Taxi Rank, turn left ir	EST into P1-3m, left into P245, left into N3, lef d Main Road (R103) towards Hillcrest, lef the same route to Fredville in reverse. nto P1-3 proceed along P1-3/ R103 towar o Inanda Road, right into Hillcrest Taxi Ra	ft into Inanda Road (M33), Right ds Hillcrest pass Drummond,
12.6	From Free Maytime S	LLE INCHANGA TO PINETO dville Taxi Rank, turn right into Stores, Kloof dropping passen	WN 9 P1-3, turn left into P245, left into N3, left gers pass Fields Hill left into Old Main Ro ong the same route to Fredville in reverse	ad, right into Anderson Road into
12.7	From Fred Durban, pa right into N Road, left 600/609) a	VILLE INCHANGA TO DURBA dville Taxi Rank, turn right into ass Marianhill Toll Plaza, left i Market Road right into Service into Wills Road and rank at ap and return from Wills Road, let	N P1-3, turn left into P 245 left into N3 and nto Berea Road North, dropping passeng Road behind English Market, join Univers oproved ranks for which rank permits have ft into Lancers Road, left into Warwick Ave per the forward route in reverse	ers, becoming old Dutch Road, sity Avenue, right into Lancers e been issued (500/289,

			<b>transport</b> Department: Transport Province of KwaZulu-Natal			GAZETTE LGKZNG71-2018-JAN REGION: ALL
1)	Ар	plication N	Number: APP0095521	2)	Gazette Number: LG	KZNG71-2018-JAN
3)	ID	NO. 69062 sociation:	P MAPHUMULO 60737087 MANDINI-SUNDUMBILI AND TUGELA TAXI	4)	Applicant Address: P O BOX 4493 MANDINI KWAZULU NATAL 4490	
5)		isting Lice NO. 66100	nce Holder: D MAPHUMULO 55829089	6)	Existing Licence Hol BOX 4493 SUNDUMBILI KWAZULU NATAL KWA-ZULU NATAL 4490	der Address:
7)		<b>pe of appl</b> i PERATING	ication: DECEASED TRANSFER AND NEW LICENCE	8)	Operating Licence N	umber: LKNKZN0126716
9)	Ve	hicle Type	: MINIBUS	10)	1 X 15 (SEATED) + 0	(STANDING)
11)	Re	gion: ILEN	1BE			
12.1		EXISTING	AUTHORITY IN THE CURRENT ROUTE NE	TWOF	ĸĸ	
		ROUTE: 3				
		From Man	axi Rank to Melmoth Taxi Rank. dini Taxi Rank use the outward routes as state Piet Retief Street turn right into Victoria Street	ed in ro and th	oute 2 above then along nen turn left into Melmot	R66/ R34 Melmoth h Taxi Rank.
	Reverse Route. From Melmoth Taxi Rank turn right into Victoria Street and left into Piet Retief Street becoming R66 proceed along backwards to the starting point using the same forward route.					
12.2	2	ROUTE: 4				
		Mandini Taxi Rank to Ulundi Taxi Rank. From Mandini Taxi Rank use the outward routes as stated in route 2 above then along R66/ R34 becoming R66 which changes into King Dinizulu Highway in Ulundi turn right into Princess Magogo Street then left into Ulundi Taxi Rank				
		Reverse Route. From Ulundi Taxi Rank turn right into Princess Magogo Street then left into King Dinizulu Highway becoming R66 then drive backwards along the same forward route.				

		<b>transport</b> Department: Transport Province of KwaZulu-Natal	GAZETTE LGKZNG71-2018-JAN REGION: ALL			
12.3	ROUTE: 2					
	From Man also chang proceed al	axi Rank to Eshowe Taxi Rank: dini Taxi Rank turn left into Road No.P459 becoming White Street at Isitheb ges into Road No.P265, proceed along and turn left and join R102.Turn left a long R66, turn left into Road No.P323 becoming John Ross Highway then ri Road and into a road which leads to Eshowe Taxi Rank.	and			
	Alternative Route: From Mandini Taxi Rank turn right into Road No.459 turn left into Road No. 258 proceed straight and turn left into R102 then drive along as stated above to the final destination.					
	and procee	g Road No.258 and turn left into N2 Free Way then left into R66 Eshowe dir ed along R66 then left turn into Kangela Road and left turn in to Mangosuthu Drive and left into Osborne Road then right into a road which leads to Eshow	L			
	then drive right into N	coute: owe Taxi Rank turn left into Main Road then right into John Ross Highway b backwards using the same forward route or from John Ross Highway proce Aangosuthu Buthelezi Drive and right into Kangela Road then right into R66 forward route.	ed into Osborne Road, then			
12.4	EXISTING	AUTHORITY IN THE CURRENT ROUTE NETWORK				
	From Man	Park to Rekens/ Isithebe, Sundumbili to Isithebe Industrial Area. dini Taxi Rank drive along as detailed in route 2 above then at Isithebe turn en Street then drive along all the main streets such as Yellow Street , Browr				
		coute. ed upon pick-up points in Isithebe Industrial Area drive along all main street same forward route.	s back to the starting point			
12.5	EXISTING	AUTHORITY IN THE CURRENT ROUTE NETWORK				
	ROUTE: 6					
	From Man and procee No.P237/ I	axi Rank to Mtubatuba Taxi Rank. dini Taxi Rank use the outward routes mentioned in route 2 above then alor ed along N2 Free Way. Drive along N2 and after passing KwaMsane Towns R618 proceed along then turn left into Riverview Road and then right into In ubatuba Road then proceed straight to the taxi rank.	hip turn right into Road			
		coute. batuba Taxi Rank drive along Inkosi Mtubatuba Road the turn left into Inyath Irive backwards using the same forward route.	i Road			

		<b>transport</b> Department: Transport Province of KwaZulu-Natal	GAZETTE LGKZNG71-2018-JAN REGION: ALL
12.6	ROUTE: 5		
	From Man becoming	axi Rank to Nongoma Taxi Rank. dini Taxi Rank use the outwards routes as stated in route 2 above then al King Dinizulu Highway in Ulundi which changes back to R66 after passing ngoma still along the same route turn left into Nongoma Taxi Rank.	
	Reverse R From Nong route.	Route. goma Taxi Rank turn right into R66 then proceed straight to the starting po	pint using the same forward
12.7	ROUTE: 7		
	From Man drive along towards R then left ar	axi Rank to Empangeni Taxi Rank. dini Taxi Rank either drive along Road No.P459 then join Road No.258 to g Road No.P459 becoming White Street at Isithebe and proceed along as 102,at Empangeni R102 becomes Grantham Highway then turn right towa nd drive along Tanner Road then right into a drive-way which leads to Em into a Long Distance Taxi Rank.	detailed above in route 2 ards Fourth Avenue Circle
		Route. bangeni Taxi Rank join Tanner Road then turn left and drive into Fourth Av 2, use the same forward route to drive back to the starting point.	venue Circle and proceed
12.8		dini Taxi Rank to Empangeni Taxi Rank, turn right from Mandini robot, tur ner Road to Empangeni Taxi Rank drop off and pick up at the rank, back t	
12.9	ROUTE: 9		
	EXISTING	AUTHORITY IN THE CURRENT ROUTE NETWORK	
	From Man	axi Rank to Stanger Taxi Rank. dini Taxi Rank make use of outward routes as detailed in route 1 above th edale Beach in Stanger turn right into Link Street and right again joining E axi Rank.	
	Reverse R From Stan	Route. Iger Taxi Rank drive backwards using the same forward route.	
12.10	ROUTE: 8		
	EXISTING	AUTHORITY IN THE CURRENT ROUTE NETWORK	
	From Man	axi Rank to Mkuze Taxi Rank. dini Taxi Rank make use of outwards routes as detailed in routes 8 & 9 at long as stated in route 14 above and arrive at Mkuze Taxi Rank.	pove, then along R102



12.11

transport

Department: Transport **Province of KwaZulu-Natal**  GAZETTE LGKZNG71-2018-JAN REGION: ALL

APPROVED ROUTES MANDINI, SUNDUMBILI & TUGELA TAXI OWNERS ASSOCIATION EXISTING AUTHORITY IN THE CURRENT ROUTE NETWORK

ROUTE: 1

Mandini Taxi Rank to Durban.

From Mandini Taxi Rank proceed along an outward road from the rank then turn right into Road No.P459, drive along then turn left into Road No.258 then proceed onto an on ramp to R102, turn left southwards along R102.At Stanger turn left into Blythedale Beach drive along R74 and then join into N2 Freeway. Proceed along N2 Freeway and turn left at Umhlanga into M41 left into M4, then proceed towards the city centre along M4 and turn right into M17W Argyle Road then left into R102 Umgeni Road. Proceed along and turn right into Leopold Street then left Market Road and then join Williams Road. Turn right into Smith Street then right into Warwick Avenue. Right into Alice Street and then left into Albert Street and park on the right into the Teacher's Centre Taxi Rank.

#### Alternative Route:

From Mandini Taxi Rank proceed as stated above in route 1. Along Road No.258 turn right into N2 Freeway drive along and at E.B. Cloete Junction turn left into N3 towards East then join Old Dutch Road becoming Alice Street then right into Market Road proceed along and drop off passengers at Berea Station then proceed along Williams Road and turn right into Smit Street and proceed as stated above to the final destination.

#### Reverse Route:

From Teacher's Centre Taxi Rank either right into Umgeni Road turn right into Leopold Street and join Conongate Road then proceed straight into N3 Freeway and drive backwards using the same forward route as stated above or drive along Umgeni Road then proceed as stated in the forward route above.

			<b>transport</b> Department: Transport Province of KwaZulu-Natal		<b>GAZETTE</b> LGKZNG71-2018-JAN REGION: ALL	
1)	Ар	plication N	lumber: APP0095535	2)	Gazette Number: LGKZNG71-2018-JAN	
3)	ĪD	NO. 81031	MAGAGULA 55913084 CHESTERVILLE WESTVILLE TA	4)	Applicant Address: HOUSE 23 4TH CRESENT CAMPBELLS TOWN PHOENIX KWA ZULU NATAL	
5)			nce Holder: NOT APPLICABLE APPLICABLE	6)	4001 Existing Licence Holder Address: NOT APPLICABLE	
7)	Ту	pe of appli	cation: NEW OPERATING LICENCE	8)	Operating Licence Number: NOTAVAILABLE	
9)	Ve	hicle Type	: MINIBUS	10)	1 X 15 (SEATED) + 0 (STANDING)	
11)	Re	gion: DUR	BAN CENTRAL			
12.1	1 FROM DURBAN TO JOHANNESBURG DIRECT RETURN					
12.2		FORM DU	RBAN TO JOHANNESBURG DIRECT RETUR	RN		
12.3		FROM UM	ILAZI (DURBAN ) TO PHONGOLO			
12.4		FROM DU	RBAN TO FREE STATE DIRECT AND RETU	RN		
12.5		FROM DU	RBAN TO PRETORIA DIRECT RETURN			
12.6		from chers	terville to port edward			
12.7	•	FROM CH RANK).	ESTERVILLE TOWNSHIP, CHESTERVILLE	EXTE	NSION 1&2 TO DURBAN (TOMATOHALL TAXI	
	INWARD ROUTE: FROM CHESTERVILLE, CHESTERVILLE EXTENSION 2, TURN INTO INGWENYA ROAD, INTO DENIS SHEPSTONE ROAD, INTO CHESTERVILLE EXTENSION 1, RETURN ALONG DENI SHEPTONE ROAD, TURN RIGHT INTO BOOTH ROAD, LEFT TO BELLAIR ROAD RIGHT INTO UMBILO RIGHT INTO FRANCOIS ROAD, TURN LEFT INTO UMBILO ROAD, TURN RIGHT INTO BEREA ROAD (LEFT INTO WARWICK AVENUE, RIGHT INTO ALICE STREET, RIGHT INTO SOLDIERS' WAY, RIGHT INTO PINE STREET) OR{ LEFT INTO WEST STREET, TURN LEFT INTO ALIWAL STREET, TURN LEFT INTO STREET) TURN RIGHT INTO RUSSELL STREET, TURN LEFT INTO LEOPOLD STREET, LEFT INTO MARKET ROAD RIGHT INTO SERVICE ROAD BEHIND THE ENGLISH MARKET, TO TOMATO HALL TAXI RANK AND RETURN AS FOLLOWS.					
		RETURN.				
		FROM WARWICK AVENUE (TOMATO HALL TAXI RANK) TURN LEFT INTO WEST STREET, TURN RIGHT INTO SYDNEY ROAD, TURN RIGHT INTO FRANCOIS ROAD, LEFT INTO BELLAIR ROAD RIGHT INTO BOOTH ROAD, TURN LEFT INTO DENIS SHEPSTONE INTO CHESTERVILLE EXTENSION AND RETURN ALONG DENIS SHEPSTONE ROAD, INTO NGWENYA ROAD, TURN LEFT INTO A ROAD LEADING TO CHESTERVILLE EXTENSION 2 AND PROCEED TO CHESTERVILLE TOWNSHIP.				
		NB: NO PA	ASSENGERS TO BE PICKED ALONG WEST	STRE	ET.	

		<b>transport</b> Department: Transport Province of KwaZulu-Natal		GAZETTE LGKZNG71-2018-JAN REGION: ALL
12.8		RBAN TO WESTVILLE PRISON. OURNEY: FROM UNIVERSITY AVENL		
	CANONG	TE ROAD INTO THE WESTERN FREE O SPINE ROAD EXTENSION LEADIN	EWAY (N3), LEFT INTO AN OFF-R	AMP INTO SPINE ROAD
	RETURN			
	(N3)EAST ROAD BE	STVILLE PRISON INTO SPINE ROAD BOUND, INTO OLD DUTCH ROAD, RIC HIND THE ENGLISH MARKET, RIGHT FAXI RANK.	GHT INTO MARKET ROAD, RIGHT	INTO SERVICE STATION
	IN TERM ASSOCIA ROUTE A 2.1 THE R RECOM 2.2 THAT CENTR ASSOC	IN SPECIFIC TO ROUTE 4 DF SECTION 25(1)(C) THE PERMITS C FION WHO ARE PERMITTED TO OPER S AT20/11/2003 ARE AMENDED AS FC OUTE TO BE USED IS THAT AS GIVE MENDATION OF ETHEKWINI MUNICI NO PICKING UP OR DROPPING AT THE OR ON SPINE ROAD,IS PERMITTED ATION IS AUTHORIZED TO RANK ON OWNER OF THE PAVILION COMPLE	RATE THE DURBAN PAVILLION/M DLLOWS: N AS PER THE PALITY AND HE PAVILLION SHOPPING DUNTIL SUCH TIME AS THE THE PAVILLION PROPERTY	
	RANK. 3. THAT WHEN AS REC COMMI	THE ASSOCIATION UTILIZES THE UN HIS DECISION IS REVIEWABLE BY T FHE ETHEKWINI MUNICIPALITY HAS ARDS THE NUMBERS OF VEHICLES JTER DEMAND ON THE ROUTE.	HE BOARD AT THE STAGE MADE RECOMMENDATIONS ARE NEEDED TO SATIFY THE	
12.9	3 B: FRO	M CHESTERVILLE EXTENSION 1, 2 &	3 TO INKOSI ALBERT LUTHULI(C	ATO MANOR) HOSPITAL.
	CHESTER CHESTER RIGHT IN	OURNEY: FROM CHESTERVILLE EXT VILLE EXTENSION 2 INTO NGWENYA VILLE EXTENSION 1, RETURN ALONG O BELLAIR ROAD TAXI RANK ON BE IOSPITAL.	ROAD , INTO DENNIS SHEPSTO G DENNIS SHEPSTONE, TURN RI	NE ROAD, INTO GHT INTO BOOTH ROAD,
	RETURN			
	HOSPITAI ROAD INT ROAD, LE	E TAXI RANK ON BELLAIR ROAD OPF ., RIGHT INTO BELLAIR ROAD, LEFT I O CHESTERVILLE EXTENSION RETU FT INTO ROAD LEADING TO CHESTE O CHESTERVILLE EXTENSION 3 TAX	NTO BOOTH ROAD, LEFT INTO E RN ALONG DENNIS SHEPSTONE RVILLE EXTENSION 2 INTO CHE	ÈNNIS SHEPSTONE E ROAD INTO NGWENYA
12.10	CHECKEF	S CENTRE IN JOYHURST STREET IN	CHATSWORTH, TO DURBAN:	
	INTO CHA HIGHWAY UNTIL TH MOORCR LEFT INTO ARENA PA RIGHT IN INTO PEL HIGGINSO FREEWAY RIGHT IN STREET, ALFRED,	ECKERS CENTRE IN JOYHURST STR TSDENE STREET, RIGHT INTO FLOR , RIGHT INTO CROSSMOOR DRIVE, L E CORNER WITH KLAARWATER DRIV OSS DRIVE, INTO ARENA PARK DRIV O ROAD 701, RIGHT INTO 702, RIGHT ARK DRIVE, LEFT INTO CHATSWORT TO WOODHURST DRIVE, INTO COLLI CAN DRIVE, LEFT INTO HAVENSIDE ON HIGHWAY, INTO GRIMBYS ROAD, 7, LEFT INTO MOORE ROAD, RIGHT IN TO SOLDIERS WAY, RIGHT INTO PINE THEN LEFT INTO PRINCE EDWARD S NTO SMITH STREET, INTO SOUTHEF REVERSE.	ENCE NIGHTINGALE DRIVE, LEF EFT INTO MOORCROSS DRIVE, E, AND RETURN ALONG ROAD 1 E, RIGHT INTO MOORTON DRIVE INTO ROAD 502, LEFT INTO ROA H CIRCLE, RIGHT INTO MAIN STF ER AVENUE, RIGHT INTO MAIN STF DRIVE, RIGHT INTO IMPALA DRIV LEFT INTO SOUTH COAST ROAD NTO WARWICK AVENUE, RIGHT I E STREET RANK NO. 84 OR ALTE TREET INTO RANK 116 AND RET	T INTO HIGGINSÓN LEFT INTO ROAD 1124 UP 124, LEFT INTO E, LEFT INTO ROAD 751, D 501, RIGHT INTO REET, INTO ROAD 301, WORTH MAIN ROAD, /E, RIGHT INTO 0, RIGHT INTO SOUTHERN NTO ALICE STREET, RNATIVELY INTO ALBERT URN ALONG PRINCE

	transport           Department:           Transport           Province of KwaZulu-Natal		GAZETTE LGKZNG71-2018-JAN REGION: ALL
12.11	EXTENSION 2 INTO NGWENYA ROAD EXTENSION 1 RETURN ALONG DENN	INTO CHESTERVILLE TOWNSHIP, INTO C , INTO DENNIS SHEPSTONE ROAD, INTO IS SHEPSTONE TURN RIGHT INTO BOOT IR ROAD OPPOSITE INKOSI ALBERT LUT	CHESTERVILLE H ROAD, RIGHT INTO
	HOSPITAL, RIGHT INTO BELLAIR ROA ROAD INTO CHESTERVILLE EXTENSI	OAD OPPOSITE INKOSI ALBERT LUTHUL D, LEFT INTO BOOTH ROAD, LEFT INTO ON RETURN ALONG DENNIS SHEPSTON CHESTERVILLE EXTENSION 2 INTO CHE ON 3 TAXI RANK.	DÈNNIS SHEPSTONE E ROAD INTO NGWENYA
12.12	FROM CHESTERVILLE WESTVILLE TA	AXI RANK WITHIN THE PROVINCE OF KZI S END ROUTE.	N ONLY. NO PICKING UP
12.13	INTO CHESTERVILLE EXTENSION1,RI BOOTH ROAD, LEFT INTO BELLAIR RI TURN LEFT INTO UMBILO ROAD, TUR INTO ALICE STREET,RIGHT INTO SOL STREET, TURN LEFT INTO ALIWAL ST	2,TURN INTO NGWENYA ROAD, INTO DEI ETURN ALONG DENNIS SHEPSTONE RO/ DAD RIGHT INTO UMBILO ROAD RIGHT IN N RIGHT INTO BEREA ROAD (LEFT INTO DIER WAY, RIGHT INTO PINE STREET. O REET, TURN LEFT INTO PINE STREET,T LEOPOLD, LEFT INTO MARKET ROAD, RIG DMATO HALL TAXI AND RETURN.	AD, TURN RIGHT INTO NTO FRANCOIS ROAD, WARWICK AVENUE RIGHT R {LEFT INTO WEST URN RIGHT INTO
	INTO SYDNEY ROAD, TURN RIGHT IN BOOTH ROAD, TURN LEFT INTO DEN ALONG DENNIS SHEPSTONE, INTO N	HALL TAXI RANK) TURN LEFT INTO WEST TO FRANCOIS ROAD, LEFT INTO BELLAIF NIS SHEPSTONE, INTO CHESTERVILLE E GWENYA ROAD, TURN LEFT INTO A ROA ROCEED TO CHESTERVILLE TOWNSHIP.	R ROAD, RIGHT INTO XTENSION AND RETURN
12.14	FROM DURBAN TO DURBAN WESTVI	LE UNIVERSITY	
	ROAD, PROCEED INTO N3 WESTBOU TURN RIGHT INTO JAN SMUTS HIGHV RESIDENTIAL AREA, RETURN ALONG TURN LEFT INTO LEFT INTO UNIVERS	I LEFT INTO WARWICK AVENUE, TURN L ND HIGHWAY, TURN LEFT INTO JAN SML VAY TURN LEFT INTO FORTY FIFTH ROA FORTY FIFTH ROAD, TURN LEFT INTO J SITY ROAD OFF RAMP, TURN RIGHT INTO URBAN WESTVILLE CAMPUS. FROM DUF	JTS HIGHWAY OFF RAMP, D VIA ETHEMBENI AN SMUTS HIGHWAY, D UNIVERSITY ROAD AND
	RAMP INTO JAN SMUTS HIGHWAY,TU RESIDENTIAL AREA,AND RETURN AL HIGHWAY,TURN LEFT INTO N3 HIGHV ROAD, INTO ALICE STREET,TURN RIG INTO COMMERCIAL ROAD, TURN RIG STREET TAXI RANK, PROCEED ALON	TVILLE CAMPUS ALONG UNIVERSITY RC IRN RIGHT INTO FORTY FIFTH ROAD VIA ONGFORTY FIFTH ROAD, TURN RIGHT IN VAY ON RAMP, JOIN N3 EASTBOUND HIG SHT INTO SOLDIERS WAY INTO GARDINE HT INTO WALNUT ROAD, TURN RIGHT IN G PINE STREET TURN RIGHT INTO RUSS I INTO THE FEEDER ROAD LEADING TO Y	ETHEMBENI TO JAN SMUTS GHWAY, OLD DUTCH ER STREET, TURN LEFT ITO PINE STREET VIA PINE GELL STREET, TURN LEFT
12.15	FROM CHESTERVILLE TO DURBAN		
	ROAD INTO NETLLETON ROAD, INTO BELLAIR ROAD, INTO JAN SMUTS HIG TURN LEFT INTO BEREA ROAD NORT INTO MARKET ROAD OR RIGHT INTO TAXI RANK AND RETURN AS FOLLOW TURN LEFT INTO CANONGATE ROAD LEFT INTO BRICKFIELD ROAD OFF-R/ HIGHWAY, TURN LEFT INTO BELLAIR	EXTENSION 3 TO CHESTERVILLE TOWN WIGGINS ROPAD, TURN RIGHT INTO WIG HWAY, TURN LEFT INTO BRICKFIELD RO H, PROCEED TO OLD DUTCH ROAD, INT A SRVICE ROAD BEHIND ENGLISH MARK S: FROM TOMATO HALL TAXI RANK INTO , PROCEED THE WESTERN FREEWAY (N AMP, TURN LEFT INTO BRICKFIELD, TUR ROAD, TURN RIGHT INTO WIGGINS ROA O CHESTERVILLE TOWNSHIP AND TO CHI	GGINS ROAD, LEFT INTO DAD, TURN LEFT INTO N3 O ALICE STREET (RIGHT KET) INTO TOMATO HALL D WARWICK AVENUE, 3), WESTBOUND, TURN N RIGHT INTO JAN SMUTS ID, INTOMAHLATHI ROAD



Transport

GAZETTE LGKZNG71-2018-JAN

Province of KwaZulu-Natal

REGION: ALL

12.16 GENERAL CONDITIONS:1. ON THE INWARD JOURNEY TO TOMATO HALL TAXI RANK NO PASSENGERS MAY BE PICKED UP IN THE CBD AND ON THE RETURN JOURNEY NO PASSENGERS MAY BE SET DOWN IN THE CBD (TAKE CBD BEING BEREA STREET, ALICE STREET, SOLDIERS WAY, PINE STREET, WEST STREET, ALIWAL STREET, RUSSEL STREET, LEOPOLD STREET, SYDNEY ROAD, UMBILO ROAD PRAUCOIS AND LIKE) 2. PICKING UP OF PASSENGERS EN ROUTE IS SUBJECT TO AGREEMENT WITH AFFECTED TAXI ASSOCIATION AS CONTEMPLATED BY SECTION 88(2) (6) OF ACT 22 OF 2000.3. ON FORWARD JOURNEY NO PASSENGERS MAY BE PICKED UP ALONG WIGGINS ROAD FROM THE CORNER OF WIGGINS AND NEW DUNBAR ROADS (EGGUMENI) UNTIL REACHING BELLAIR ROAD AND ON THE RETURN JOURNEY NO PASSENGERS MAY BE SET DOWN ON THE SAME STRECH OFROAD. 4. PASSENGERS MAY ONLY BE PICKED OR SET DOWN AT DESIGNATED TAXI STOPS OR TAXI RANK AND BUS RANK OR BUS STOPS MAY NOT BE USED. 5. ENTRY OR RANKING ON PRIVATE PROPERTY IS NOT PERMITTED WITHOUT WRITTEN PERMISSION OF THE LANDLORD, A COPY OF WHICH MUST BE SUPPLIED TO THE BOARD. 6. WITHOUT HAVING ENTERED INTO AN AGREEMENT WITH OTHER OPERATORS ON A COMMON ROUTE, AS CONTEMPLATED BY SECTION 88(2) (B) OF ACT 22 OF 2000, THE PICKING UP OR SETTING DOWN OF PASSENGERS ON SUCH ROUTE IS NOT PERMITTED. A COPY OF SUCH AGREEMENT MUST BE SUPPLIED TO THE BOARD. 7. AT RANKS, WHETHER ON STREET OR OFF STREET, ONLY THE TAXIS THAT CAN BE ACCOMODATED IN THE DEMARCATED AREA MAY OCCUPY THE RANK, EXCESS VEHICLES MUST HOLD ELSEWHERE AT DESIGNATED HOLDING AREAS. 8. RANK PERMITS OR LETTERS OF AUTHORITY MUST BE PRODUCED INRESPECT OF ALL RANKS IN MUNICIPAL AREAS, IN PARTICULAR MAJORTOWNS AND CITIES AND IN PARTICULAR INTER-PROVINCIAL DESTINATIONS. 9. THE ALLOCATION OF ANY ROUTE OR PORTION OF A ROUTE IS SUBJECT TO THE CONDITION THAT IT HAS BEEN APPROVED AND ALLOCATED IN GOOD FAITH AND THAT SUCH ROUTE WILL BE INVALID SHOULD IT TRANSPIRE THAT THE ROUTE OR PORTION THERE OF WILL, OR HAS CAUSED CONFLICT DUE TO IT HAVING BEEN APPROVED BASED ON INCORRECT OR FALSE INFORMATION SUPPLIED TO THE BOARD OR AS ARESULT OF AN ERROR. IN SUCH INSTANCE THE OPERATING LICENCE MUST BE RETURNED TO THE BOARD FOR CORRECTION.10. THE VEHICLE MUST BE COVERED BY MOTOR VEHICLE INSURANCE ASWELL AS PERSONAL LIABILITY INSURANCE CHESTERVILLE TO PINETOWN. 12.17 FROM CHESTERVILLE RANK RIGHT INTO SPINE ROAD LEFT INTO N3, LEFT INTO M13, RIGHT EDEN ROAD, RIGHT STAPLETON ROAD, LEFT TO OLD MAIN ROAD, LEFT TO MOODIE STREET, RIGHT TO HILL STREET TAXI RANK AND RETURN. 12.18 CHESTERVILLE RANK TO WESTVILLE VARSITY COLLEGE. FROM CHESTERVILLE RANK TO WARWICK AVENUE TO CANNONGATE ROAD TO N3 TURN TO ST JAMES AVENUE, TURN LEFT TO LINK ROAD TO VARSITY COLLEGE. RETURN ROUTE: FROM LINK ROAD TURN RIGHT TO ST JAMES AVENUE TO N3 TO OLD DUTCH ROAD. RIGHT TO MARKET ROAD TO SERVICES ROAD TO CHESTERVILLE RANK. 12.19 DURBAN TO DURBAN WESTVILLE UNIVERSITY INWARD JOURNEY. FROM WILLS ROAD TAXI RANK, TURN LEFT TO WARWICK AVENUE, TURN LEFT TO CANNONGATE ROAD PROCEED TO N3 WESTBOUND HIGHWAY, TURN LEFT TO JAN SMUTS HIGHWAY OFF-RAMP, TURN RIGHT INTO JAN SMUTS HIGHWAY, TURN LEFT TO FORT FIFTH ROAD VIA ETHEMBENI RESIDENTIAL AREA, RETURN ALONG FORTY FIFTH ROAD, TURN LEFT INTO JAN SMUTS HIGHWAY, TURN LEFT INTO UNIVERSITY ROAD OFF-RAMP, TURN RIGHT INTO UNIVERSITY ROAD AND PROCEED TO THE UNIVERSITY OF DURBAN WESTVILLE CAMPUS. OUTARD JOURNEY: FROM THE UNIVERSITY OF DURBAN WESTVILLE CA, PUS ALONG UNIVERISTY ROAD, TURN LEFT AND ON RAMP INTO JAN SMUTS HIGHWAY, TURN RIGHT INTO FORTY FIFTH ROAD VIA ETHEMBENI RESIDENTIAL AREA AND RETURN ALONG FORTY FIFTH ROAD, TURN RIGHT INTO JAN SMUTS HIGHWAY, TURN LEFT INTO N3 HIGHWAY ON RAMP, JOIN N3 EASTBOUND HIGHWAY, OLD DUTCH ROAD, INTO ALICE STREET, TURN RIGHT INTO OLD SOLDIERS WAY INTO GARDINER STREET, TURN LEFT INTO COMMERCIAL ROAD, TURN RIGHT INTO WALNUT ROAD, TURN RIGHT INTO PINE STREET VIA PINE STREET TAXI RANK PROCEED ALONG PINE STREET, TURN RIGHT INTO RUSSEL STREET, TURN LEFT INTO LEOPOLD STREET, TURN RIGHT INTO FEEDER ROAD LEADING INTO WARWICK AVENUE (TOMATO HALL TAXI RANK).



Department: Transport **Province of KwaZulu-Natal** 

## **GAZETTE** LGKZNG71-2018-JAN REGION: ALL

12.20 PAVILION TO PINETOWN.

FROM PAVILION RANK INTO SPINE ROAD TURN LEFT INTO N3, LEFT M13 RIGHT TO EDEN ROAD, RIGHT<br/>TO STAPLETON ROAD, LEFT TO OLD MAIN ROAD, LEFT TO MOODIE STREET, RIGHT TO HILL STREETND<br/>LEFT INTO HILL STREET TAXI RANK AND RETURN.12.21DURBAN TO WESTVILLE WESTWOOD CENTRE.FROM WARWICH AVENUE (TOMATO HALL) TAXI RANK TURN RIGHT INTO WARWICK AVENUE, TURN<br/>LEFT INTO CANNONGATE ROAD, PROCEED TO N3, TURN LEFT TO JAN SMUTS HIGHWAY OFF-RAMP,<br/>TURN RIGHT INTO JAN SMUTS HIGHWAY PROCEED TO M13 AND TURN LEFT INTO ESSEX TERRACE,<br/>RIGHT INTO UNIVERSITY ROAD AND TURN RIGHT INTO MOTT RAMDALE ROAD AND PROCEED ITO NEW<br/>WESTWOOD SHOPPING CENTRE AND RETURN.

			<b>transport</b> Department: Transport Province of KwaZulu-Natal		<b>GAZETTE</b> LGKZNG71-2018-JAN REGION: ALL
1)	Ар	plication N	lumber: APP0095531	2)	Gazette Number: LGKZNG71-2018-JAN
3)	Ю	<b>NO</b> . 64010	M HARWOOD 70084086 NOT AVAILABLE	4)	Applicant Address: 12 AGAPANTHS PLACE EASTWOOD PIETERMARITZBURG 3201
5)	Ex ID	isting Lice NO. NOT A	nce Holder: NOT APPLICABLE APPLICABLE	6)	Existing Licence Holder Address: NOT APPLICABLE
7)	Ту	pe of appli	cation: NEW OPERATING LICENCE	8)	<b>Operating Licence Number:</b> NOTAVAILABLE
9)	Ve	hicle Type	: OTHER	10)	1 X 0 (SEATED)
11)	Re	gion: UMG	GUNGUNDLOVU		
12.1		SCHOLAR	S AND THEIR PERSONAL EFFECTS:		
		FIRST LEF OF STREI ADELAAR PAILMAN INTO KING FIRST RIG THEN PIC ROAD THI THEN TUF STARLING PARK INT MARAIS N INTO BISF MANNING ROAD CR AND ETHA BACK TUF OLD GRE MANNING TABLE MO	T INTO STRELITZIA PLACE, PICK UP ETHA TZIA PLACE TURN LEFT INTO ADELAAR RC ROAD CARRY ON TURN LEFT INTO PAILM DRIVE TURN RIGHT INTO SHEPPARD PLAC GFISHER ROAD TURN LEFT INTO STARLING WIT INTO WEAVER ROAD PICK UP BROOKI K UP SHANTON KOPMAN AT NO 75 WEAVE EN FIRST RIGHT INTO PIKKAWYN ROAD PI RN LEFT INTO CUCKOO ROAD TURN RIGH S ROAD : MEET UP AT THE ROBOT IN BISH O CARRIAGE WAY TURN INTO CINDERELL IO 6 CINDERELLA TERRACE THEN GO BAC HOPSTOWE ROAD MEET UPWITH THE ROE AVENUE THEN TURN INTO ROYSTON RO/ OSS OVER INTO OTTOS BLUFF ROAD TUR ER ROAD THEN TURN RIGHT INTO BOTTLE ROAD CROSS OVER CAMPHOR ROAD INTO OP OFF CASSIDY ALFREDSON, LEE JEAN AN HADDEN AT 30 HICKORY ROAD THAT IS RN LEFT INTO SYRINGA ROAD THEN RIGH	IN HA DAD C AN DE CE TH G ROA LYN P ER RC CK UF T INTC OPST A TEF CK INT 30T A A TEF CK INT 30T A AD. CO SYRII SYRII SYRII ON RC BISH INGFI	ORSCHE NO 73 WEAVER ROAD CARRY ON DAD.THEN TURN RIGHT INTO TARENTALL P LEEJEAN ADAMS AT NO12 PIKKAWYN ROAD D TARENTALL ROAD THEN TURN LEFT INTO OWE ROAD CROSS OVER TO CINDERELLA RACE THIRD RIGHT PICK UP KRISSLYN O CARRIAGE WAY TURN LEFT AT THE ROBOT T ORTHMANN ROAD THEN CROS OVER INTO OME TO THE ROBOT AT OLD GREYTOWN FT INTO CEDAR ROAD WHICH MEETS UP WITH SH ROAD THEN TURN LEFT INTO SYRINGA T IS WOODLANDS PRIMARY SCHOOL. TURN NGA ROAD THEH TURN LEFT INTO HICKORY IS, SHANTON KOPMAN, BROOKLYN PORSCHE THORNE SECONDARY SCHOOL. THEN GO D OTTOS BLUFF ROAD WHICH MEETS UP WITH DAD THEN AT THE ROBOT TURN LEFT INTO OPSTOWE ROAD THEN TURN LEFT INTO

			<b>transport</b> Department: Transport Province of KwaZulu-Natal		GAZETTE LGKZNG71-2018-JAN REGION: ALL
1)	Ар	plication N	lumber: APP0095537	2)	Gazette Number: LGKZNG71-2018-JAN
3)	ID As	NO. 72041	THOOLSIRAM 25061086 PINETOWN TAXI OWNERS ASSOCIATION	4)	Applicant Address: 24 - 27 TH AVENUE UMHLATHUZANA TOWNSHIP DURBAN KWA-ZULU NATAL 4092
5)			nce Holder: NOT APPLICABLE APPLICABLE	6)	Existing Licence Holder Address: NOT APPLICABLE
7)	Ту	pe of appli	cation: NEW OPERATING LICENCE	8)	<b>Operating Licence Number:</b> LGKZN1503000550
9)	Ve	hicle Type	: MINIBUS TAXI	10)	1 X 9-16 (SEATED) + 0 (STANDING)
11)	Re	gion: DUR	BAN WEST		
12.1		PINETOW	N TO DURBAN.		
	FROM LINK ROAD TAXI RANK IN PINETOWN, LEFT INTO FORD ROAD, INTO CHAPEL STREET, RIGHT INTO CROMPTON STREET, LEFT INTO UNDERWOOD ROAD ALONG BARTLETT ROAD, STAPPLETON ROAD, ENTABENI ROAD AND CARVELL ROAD TO MAIN ROAD (M5) AND PROCEED ALONG M5 WHICH BECOMES SARNIA ROAD INTO UMBILO (R102), RIGHT INTO BEREA ROAD, INTO LANCERS ROAD, LEFT INTO WARWICK AVENUE, RIGHT INTO ALICE STREET, RIGHT INTO SOLDIERS WAY, LEFT INTO COMMERCIAL ROAD. LEFT INTO ALIWAL STREET, LEFT INTO ORDNANCE ROAD, INTO LEOPOLD STREET, LEFT INTO MARKET ROAD AND PROCEED TO RANK 95 ON MARKET ROAD.				
		RETURN.			
		FREEWAY TO ROSS UNDERW		I SWA G SAF EFT II	LES DRIVE), RIGHT INTÓ SARNIA ROAD (M5) RNIA ROAD (M5) WHICH BECOMES MAIN ROAD, NTO MOODIE STREET, RIGHT INTO HILL
		ALTERNA	TIVE.		
		BETWEEN		EED L	E ROUTE AS IN 1.1 UP TO THE INTERSECTION EFT INTO AND ALONG STELLA ROAD UNTIL ITS ROAD TAXI RANK AS IN 1.1.

			<b>transport</b> Department: Transport Province of KwaZulu-Natal		<b>GAZETTE</b> LGKZNG71-2018-JAN REGION: ALL
1)	Ap	plication N	lumber: APP0095542	2)	Gazette Number: LGKZNG71-2018-JAN
3)	ID	NO. 2008/0	GUMELIDE TRADING ENTERPRISE 032642/23 CALUZA TAXI ASSOCIATION	4)	Applicant Address: P O BOX 11154 DORPSPUIT PIETERMARITZBURG 3206
5)	) Existing Licence Holder: FS SIBIYA ID NO. 6305155806083			6)	<b>Existing Licence Holder Address:</b> P O BOX 11154 DORPSPRUIT KWA-ZULU NATAL 3206
7)	Ту	pe of appli	cation: NORMAL TRANSFER	8)	<b>Operating Licence Number:</b> LGKZN0403000402
9)	Ve	hicle Type	: MINIBUS	10)	1 X 15 (SEATED) + 0 (STANDING)
11) 12.1		-	GUNGUNDLOVU		
	TAXI TERMINAL (KPC0093) FROM: C19, C9, CALUZA, MR7, MOSES MABHIDA (EDENDALE), LANGALIBALEL STREET), BOSHOFF STREET. OUTBOUND ORIGIN: PROFESSOR NYEMBEZI (SYMONS CENTRE) TAXI TERMI HAREWOOD TERMINUS (KPE050). FROM: PIETERMARITZ STREET, PINE STREET, EDENDALE, MR7, CALUZA, C9,			ENTRE) TAXI TERMINAL (KPC0093) TO	
		ALTERNA	TIVE ROUTINGS		
			: C19, C9, CALUZA, MR7, MOSES MABHID RETIEF STREET, CHURCH STREET.	A (EDE	NDALE), LANGALIBALELE (LONGMARKET
			9, C9, CALUZA, MR7, MOSES MABHIDA (E RETIEF STREET, PIETERMARITZ STREET		
	FROM: C19, C9, CALUZA, MR7, MOSES MABHIDA STREET), RETIEF STREET, PIETERMARITZ STRE				
		OUTBOUND			
	FROM : PIETERMARITZ STREET, WEST STREET BUS / TAXI STATION, WEST STREET, JABU NDLOVU STREET, MOSES MABHIDA (EDENDALE), MR7, CALUZA, C9, C19.				
	FROM: PIETERMARITZ STREET, WEST STREET BUS / TAXI STATION, WEST STREET, BURGER STREET, MOSES MABHIDA (EDENDALE), MR7, CALUZA, C9, C19.			(I STATION, WEST STREET, BURGER STREET,	
			ETERMARITZ STREET, WEST STREET BU CAMPSDRIFT, MOSES MABHIDA (EDENDA		(I STATION, WEST STREET, PRINCE ALFRED IR7, CALUZA, C9, C19.

		<b>transport</b> Department: Transport <b>Province of KwaZulu-Natal</b>		GAZETTE LGKZNG71-2018-JAN REGION: ALL
12.2	CALUZA	KWA-RISHO		
		) ORIGIN: CALUZA RESERVOIR TAXI TERMINAL (KPC0093).	TERMINUS (KPE0043) TO PROFESSO	OR NYEMBEZI (SYMONS
		1, CALUZA, MR7, MOSES MABH F STREET.	IDA (EDENDALE), LANGALIBALELE (L	ONGMARKET STREET),
	OUTBOU	ND <sup>°</sup> ORIGIN: PROFESSOR NYEN DIR TERMINUS (KPE0043).	IBEZI (SYMONS CENTRE) TAXI TERN	/INAL (KPC0093) TO CALUZA
	FROM: PI	ETERMARITZ STREET, PINE ST	REET, MOSES MABHIDA (EDENDAL	E), MR7, CALUZA, C1.
	ALTERNA	TIVE ROUTINGS		
		) FROM: C1, CALUZA, MR7, MO , RETIEF STREET, CHURCH ST	SES MABHIDA (EDENDALE), LANGAL REET.	IBALELE (LONGMARKET
			IDA (EDENDALE), LANGALIBALELE (L T, BOURKE STREET, CHURCH STRE	
	FROM: C RETIEF S	1, CALUZA, MR7, MOSES MABH TREET, PIETERMARITZ STREE	IDA (EDENDALE), LANGALIBALELE (L T, SYMONS, CHURCH STREET, BOSI	ONGMARKET STREET), HOFF STREET
	оитвои	ND		
		ETERMARITZ STREET, WEST S MOSES MABHIDA (EDENDALE)	TREET BUS / TAXI STATION, WEST S , MR7, CALUZA, C1.	STREET, JABU NDLOVU
		ETERMARITZ STREET, WEST S IABHIDA (EDENDALE), MR7, CA	TREET BUS / TAXI STATION, WEST S LUZA, C1.	STREET, BURGER STREET,
			TREET BUS / TAXI STATION, WEST S A (EDENDALE), MR7, CALUZA, C1.	STREET, PRINCE ALFRED
12.3	2. MBANJ	IWA.		
	(KPC0093	MBANJWA TERMINUS (KPE004 3)	5) PROFESSOR NYEMBEZI (SYMONS ES MABHIDA (EDENDALE), LANGALIE	
		, BOSHOFF STREET.	,,,	
	OUTBOU ORIGIN: (KPE0045	PROFESSOR NYEMBEZI (SYM0	ONS CENTRE) TAXI TERMINAL (KPC0	093) MBANJWA TERMINUS
			STREET, EDENDALE, MR7, CALUZA, N	/IBANJWA.
	ALTERNA	TIVE ROUTINGS.		
	STREET) MBANJW RETIEF S MBANJW	, RETIEF STREET, CHURCH ST A, CALUZA, MR7, MOSES MABH TREET, PIETERMARITZ STREE A, CALUZA, MR7, MOSES MABH	DSES MABHIDA (EDENDALE), LANGAI REET. IIDA (EDENDALE), LANGILABELELE ( T, BOURKE STREET, CHURCH STRE IIDA (EDENDALE), LANGALIBALELE ( T, SYMONS, CHURCH STREET, BOSI	LONGMARKET STREET), ET. LONGMARKET STREET),
	NDLOVU PIETERM MABHIDA PIETERM	STREET, MOSES MABHIDA (EE ARITZ STREET, WEST STREET (EDENDALE), MR7, CALUZA, M ARITZ STREET, WEST STREET	EST STREET BUS / TAXI STATION, W ENDALE), MR7, CALUZA, MBANJWA. BUS / TAXI STATION, WEST STREET IBANJWA. BUS / TAXI STATION, WEST STREET DALE), MR7, CALUZA, MBANJWA.	, BURGER STREET, MOSES

		<b>transport</b> Department: Transport Province of KwaZulu-Natal		GAZE LGKZNG71-2 REGION: AL	2018-JAN		
1)	Application	Number: APP0095547	2)	Gazette Number: LGKZNG71-2018	JAN		
3)	ID NO. 2008/	GUMELIDE TRADING ENTERPRISE 032642/23 : CALUZA TAXI ASSOCIATION	4)	Applicant Address: PO BOX11154 PMBURG 3206			
5)	Existing Lice ID NO. 63057	ence Holder: FS SIBIYA 155806083	6)	Existing Licence Holder Address: P O BOX 11154 DORPSPRUIT KWA-ZULU NATAL 3206			
7)	Type of appl	ication: NORMAL TRANSFER	8)	Operating Licence Number: LGKZN0403000491			
9)	Vehicle Type	e: MINIBUS	10)	1 X 15 (SEATED) + 0 (STANDING)			
11)	Region: UM	GUNGUNDLOVU					
12.1	HAREWC	OOD / DAMBULA					
	INBOUND <sup>®</sup> ORIGIN: HAREWOOD TERMINUS (KPE0050) TO PROFESSOR NYEMBEZI (SYMONS CENTRE) TAXI TERMINAL (KPC0093) FROM: C19, C9, CALUZA, MR7, MOSES MABHIDA (EDENDALE), LANGALIBALELE (LONGMARKET STREET), BOSHOFF STREET.						
	HAREWC	ND ORIGIN: PROFESSOR NYEMBEZI (SYM( OOD TERMINUS (KPE050). IETERMARITZ STREET, PINE STREET, EDE		, , , , , , , , , , , , , , , , , , ,	) ТО		
	ALTERNA	ATIVE ROUTINGS					
		D: C19, C9, CALUZA, MR7, MOSES MABHIDA , RETIEF STREET, CHURCH STREET.	(EDE	NDALE), LANGALIBALELE (LONGM	ARKET		
		19, C9, CALUZA, MR7, MOSES MABHIDA (EI , RETIEF STREET, PIETERMARITZ STREET			KET		
	FROM: C19, C9, CALUZA, MR7, MOSES MABHIDA (EDENDALE), LANGALIBALELE (LONGMARKET STREET), RETIEF STREET, PIETERMARITZ STREET, SYMONS, CHURCH STREET, BOSHOFF STREET.						
	OUTBOUND						
	FROM : PIETERMARITZ STREET, WEST STREET BUS / TAXI STATION, WEST STREET, JABU NDLOVU STREET, MOSES MABHIDA (EDENDALE), MR7, CALUZA, C9, C19.						
	FROM: PIETERMARITZ STREET, WEST STREET BUS / TAXI STATION, WEST STREET, BURGER STREET, MOSES MABHIDA (EDENDALE), MR7, CALUZA, C9, C19.						
		IETERMARITZ STREET, WEST STREET BUS CAMPSDRIFT, MOSES MABHIDA (EDENDA			E ALFRED		

		<b>transport</b> Department: Transport <b>Province of KwaZulu-Natal</b>		GAZETTE LGKZNG71-2018-JAN REGION: ALL
12.2	CALUZA	KWA-RISHO		
		) ORIGIN: CALUZA RESERVOIR T TAXI TERMINAL (KPC0093).	ERMINUS (KPE0043) TO PROFESSO	DR NYEMBEZI (SYMONS
		1, CALUZA, MR7, MOSES MABHII F STREET.	DA (EDENDALE), LANGALIBALELE (L	ONGMARKET STREET),
	OUTBOU	ND <sup>°</sup> ORIGIN: PROFESSOR NYEMI DIR TERMINUS (KPE0043).	BEZI (SYMONS CENTRE) TAXI TERM	IINAL (KPC0093) TO CALUZA
	FROM: PI	ETERMARITZ STREET, PINE STR	REET, MOSES MABHIDA (EDENDALE	E), MR7, CALUZA, C1.
	ALTERNA	TIVE ROUTINGS		
		) FROM: C1, CALUZA, MR7, MOSI , RETIEF STREET, CHURCH STR	ES MABHIDA (EDENDALE), LANGALI EET.	BALELE (LONGMARKET
			DA (EDENDALE), LANGALIBALELE (L , BOURKE STREET, CHURCH STREE	
	FROM: C RETIEF S	1, CALUZA, MR7, MOSES MABHII TREET, PIETERMARITZ STREET	DA (EDENDALE), LANGALIBALELE (L , SYMONS, CHURCH STREET, BOSH	ONGMARKET STREET), HOFF STREET
	ОИТВОИ	ND		
		ETERMARITZ STREET, WEST ST MOSES MABHIDA (EDENDALE),	REET BUS / TAXI STATION, WEST S MR7, CALUZA, C1.	STREET, JABU NDLOVU
		ETERMARITZ STREET, WEST ST IABHIDA (EDENDALE), MR7, CAL	REET BUS / TAXI STATION, WEST S UZA, C1.	TREET, BURGER STREET,
			REET BUS / TAXI STATION, WEST S (EDENDALE), MR7, CALUZA, C1.	STREET, PRINCE ALFRED
12.3	2. MBANJ	IWA.		
	(KPC0093	MBANJWA TERMINUS (KPE0045)	) PROFESSOR NYEMBEZI (SYMONS S MABHIDA (EDENDALE), LANGALIB	,
		, BOSHOFF STREET.		
	OUTBOU ORIGIN: (KPE0045	PROFESSOR NYEMBEZI (SYMO	NS CENTRE) TAXI TERMINAL (KPC00	093) MBANJWA TERMINUS
			REET, EDENDALE, MR7, CALUZA, N	IBANJWA.
	ALTERNA	TIVE ROUTINGS.		
	STREET) MBANJW RETIEF S MBANJW	, RETIEF STREET, CHURCH STR A, CALUZA, MR7, MOSES MABHI ITREET, PIETERMARITZ STREET A, CALUZA, MR7, MOSES MABHI	SES MABHIDA (EDENDALE), LANGAL EET. DA (EDENDALE), LANGILABELELE (L , BOURKE STREET, CHURCH STREE DA (EDENDALE), LANGALIBALELE (L , SYMONS, CHURCH STREET, BOSH	LONGMARKET STREET), ET. LONGMARKET STREET),
	NDLOVU PIETERM MABHIDA PIETERM	STREET, MOSES MABHIDA (EDE ARITZ STREET, WEST STREET E (EDENDALE), MR7, CALUZA, ME	BUS / TAXI STATION, WEST STREET	, BURGER STREET, MOSES

		<b>transport</b> Department: Transport Province of KwaZulu-Natal		<b>GAZETTE</b> LGKZNG71-2018-JAN REGION: ALL
1)	Application N	lumber: APP0095570	2)	Gazette Number: LGKZNG71-2018-JAN
3)	ID NO. 60010	V SHABALALA 35361080 MADADENI TAXI OWNERS ASSOCIATION	4)	<b>Applicant Address:</b> PO BOX 14069 MADADENI KWAZULU- NATAL 2951
5)	Existing Lice ID NO. NOT A	nce Holder: NOT APPLICABLE APPLICABLE	6)	Existing Licence Holder Address: NOT APPLICABLE
7)	Type of appli	cation: NEW OPERATING LICENCE	8)	Operating Licence Number: LGKZN0103000168
9)	Vehicle Type	: MINIBUS	10)	1 X 15 (SEATED) + 0 (STANDING)
11)	Region: AMA	JUBA		
12.1	RANK IN I STREET, STRAIGH RIGHT IN RETURN	NEWCASTLE PROCEED STRAIGHT ACROS TURN LEFT AT KIRKLAND STREET, TURN F T VIA ARBOR PARK SUBURBS, TURN LEFT TO P483 PROCEED STRAIGHT TURN LEFT THE SAME ROAD TO CAVERN ROBOT, TUF	S TEF RIGHT ENTE AT CA RN LE	T AT ALLAN STREET (MAIN STREET) PROCEED ER N11 ROAD PROCEED STRAIGHT, TURN AVERN ROBOT TO (PICK UP POINT) SECTION 6
12.2	FROM NE STREET, TURN TO ROAD, TU	TURN RIGHT ENTER ALLEN STREET, TURI PETERS ROAD, TURN RIGHT TO COLENSI	N RIGI E ROA	T AT VOORTREKKER, TURN LEFT TO KIRKLANE GHT TO N11, TURN LEFT TO HELPMEKKAR, AD, TURN LEFT TO R103, ENTER ALEXANDRA OVED ESTCOURT TAXI RANK. RETURN WITH
12.3	FROM NE VOORTRE TURN LEF INDUSTRI TURN LEF	T TO N11, TURN LEFT TO HELPMEKKAR F AL, TURN RIGHT TO COLENSO ROAD, TUP	STRE ROAD, RN RIG	CROSS TERMINUS STREET, ENTER EET, TURN RIGHT ENTER ALLEN STREET, , TURN RIGHT TO PETERS ROAD THROUGH GHT TON3, TURN LEFT TO CHURCH STREET, RG APPROVED TAXI RANK. RETURN WITH THE
12.4	FROM NE VOORTRE PROCEEE ROAD, TU STREET,	EKKER STREET, TURN LEFT INTO KIRKLAN O STRAIGHT, TURN RIGHT TO N11, TURN L IRN RIGHT TO COLENSO ROAD, TURN LEF TURN LEFT TO ALBERT ROAD, TURN RIGH K CORNER OF UMNGENI ROAD AND OSBO	ID STI EFT T T TO IT TO	ACROSS TERMINUS STREET, TURN RIGHT AT TREET, TURN RIGHT ENTER ALLEN STREET TO HELPMEKKAR, TURN RIGHT TO PETERS 9 R103, TURN LEFT TO N3, TURN LEFT TO ALICE 9 MNGENI ROAD ENTER APPROVED DURBAN ROAD. RETURN WITH THE SAME ROUTE TO
12.5	PICK AND	DADENI SHOPRITE SHOPPING CENTRE TO DROP TO AND FROM AND TURN TO MAD		- SECTIONS WITHIN MADADENI TOWNSHIP. NI SHOPRITE SHOPPING CENTRE.
12.6	FROM MA ACROSS RIGHT AT PROCEEL RIGHT AT BLOODRI TO VRYHI VIA VRYH PROCEEL	TERMINUS STREET INTO VOORTREKKER ALLEN STREET PROCEED STRAIGHT VIA STRAIGHT TURN RIGHT TO P483 ROAD V UTRECHT ROAD INTERSECTION ENTER F VER ENTER R33 ROAD AND R34 PROCEED EID, TURN RIGHT AT CROSS ROADS BEFO EID PROCEED STRAIGHT VIA MELMOTH, T STRAIGHT ON R34 ENTER EMPANGENI M ENTER ?A? TAXI RANK EMPANGENI, RETU	STRE ARBC (IA BL R34 R0 ) STR ) STR INRE EI FURN 1AIN F	ROAD TURN RIGHT AT BOXER SHOPPING

		<b>transport</b> Department: Transport Province of KwaZulu-Natal	GAZETTE LGKZNG71-2018-JAN REGION: ALL
12.7	FROM NE STREET A AND TUR	TLE TO FRANKFORT WCASTLE TAXI RANK EXIT WITH VOORTREKKER STREET AND TURI AND TURN LEFT TO 31 ALLEN STREET AND TURN LEFT TO ROAD R3 N LEFT TO R34 ENTER WITH BACK STREET FRANKFORT WITH RIGH DI STREET ENTER INTO APPROVED TAXI RANK IN FRANKFORT AND WTE.	4 TURN RIGHT TO R103 T AND TURN RIGHT
12.8		TLE TO NORMANDIEN.	
	TURN RIG	EWCASTLE TAXI RANK EXIT WITH TERMINUS STREET TURN LEFT WI GHT WITH SCOTT STREET TO LENNOXTON WITH ROAD P39 TO NORI NG USING SAME ROUTE.	
12.9	SIBHASH	A (KILBARCHAN).	
		EWCASTLE TAXI RANK, TURN LEFT INTO TERMINUS STREET, TURN I TURN LEFT AT KIRKLAND STREET, AND TURN RIGHT AT ALLEN STR	
	ALTERNA	TIVE.	
	STREET, ALLEN ST RETURN RETURN RETURN STRAIGH	EWCASTLE TAXI RANK, TURN RIGHT AT TERMINUS STREET, TURN L TURN LEFT AT HOSPITAL VIA PROVINCIAL HOSPITAL NEWCASTLE F REET, PROCEED TURN RIGHT INTON11 LADYSMITH ROAD, TURN RI SAME ROUTE ACROSS N11, LEFT INTO KILBARCHEN VILLAGE, TURN SAME ROUTE TURN LEFT INTO INGAGANE ROAD, TURN LEFT TO KIL SAME ROUTE TURN LEFT, AT BUTHELEZI STREET VIA OLD POWERS T INTO INGAGANE TOWNSHIP TURN LEFT INTO INGAGANE CLUB INT I TOWNSHIP OFFICE RETURN WITH SAME ROUTE TO MADADENI.	PRISON TURN RIGHT INTO IGHT TO INDIAN VILLAGE I LEFT AT 4TH AVENUE LBARCHEN GOLF CLUB STATION. PROCEED
	ALTERNA	TIVE.	
	VOORTRE SUTHERL HOSPITAI LEFT ENT KARBOCH ENTER VI TO NEWC	ROM NEWCASTLE TAXI RANK PROCEED ACROSS TERMINUS STREE EKKER STREET, TURN RIGHT AT KIRKLAND STREET, PROCEED STR AND STREET VIA PICK N PAY SHOPPING CENTER VIA TECHNIKON S L STREET PROCEED STRAIGHT TURN RIGHT ALLEN STREET VIA AR ER N11 TURN RIGHT INTO P483 ROAD TO MADADENI, OSIZWENI AN HEM VIA KARBOCHEM PROCEED STRAIGHT VIA ROY POINT CEMETE EZIBUHLE SETTLEMENT (KNOWN AS EMPONGPONGWENI) RETURN CASTLE APPROVED TAXI RANK. ALTERNATIVE TO ROUTE 11TURN RI URN AND TURN LEFT TO VEZIBUHLE.	AIGHT TURN LEFT AT SA. TURN LEFT AT BOR PARK SUBURB, TURN D UTRECHT, TURN RIGHT ERY, PROCEED STRAIGHT WITH THE SAME ROUTE
12.10	MADADE	NI TO NEWCASTLE.	
	THE COR VIA EYAK LOKOTHV PROCEEL SECTION MOTORS TURN LEF PROCEEL VIA CIRCU AMAJUBA ACROSS TURN RIG WESSELS ACROSS ENTER H HARDWIC PROCEEL STREET,	I SECTION 7(P) PROCEED STRAIGHT TO KWAMAKHULUKHULU SUPE NER PROCEED STRAIGHT, TURN RIGHT ENGULUBENI OR KUSAKUS HO SHOPPING COMPLEX PROCEED STRAIGHT VIA EKHAMDUZE STO VAYO BRICK & TILE SUPPLY, TURN RIGHT AT EKHAMDUZELIQUOR S D, STRAIGHT TURN RIGHT, AT INTERSECTION, ENTER ROAD BETWE 6, TURN LEFT PROCEED STRAIGHT, VIA AMAZULU HIGH SCHOOL, T SPARES. PROCEED STRAIGHT ON ROAD BETWEEN MADADENI HOS TAT ZENZELE SHOPPING CENTRE ENTER ROAD BETWEEN SECTIO D STRAIGHT TURN RIGHT ENTER ROAD SECTION 5 AND OPEN VELD UIT OFFICE, VIA AMAJUBA TECHNOLOGY CENTRE PROCEED STRAIG COLLEGE, VIA MAGISTRATES OFFICE, VIA MADADENI POLICE STAT ROBOT, TURN RIGHT ON P483 ROAD, TO NEWCASTLE, VIA MATUKU SHT KEYWAY ROBOT ENTER ASIPHEPHE ROAD PROCEED STRAIGH S DRIVE, VIA EMABHODINI PROCEED STRAIGHT VIA ENGINE GARAG 4 WAY STOP TURN RIGHT AT ROBOT INTO FARADAY STREET, VIA K ARDWICK STREET, TURN OR PROCEED STRAIGHT, VIA VLAM CRESC CK STREET PROCEED STRAIGHT, TURN LEFT KINGS HOTEL ENTER D STRAIGHT, TURN LEFT. ALLEN STREET PROCEED STRAIGHT, TUR TURN RIGHT AT VOORTREKKER STREET PROCEED STRAIGHT, TUR TURN RIGHT AT VOORTREKKER STREET PROCEED STRAIGHT, TUR TURN RIGHT AT ROBOT ENTER STREET PROCEED STRAIGHT, TUR TURN RIGHT AT NOORTREKKER STREET PROCEED STRAIGHT, TUR TURN RIGHT AT VOORTREKKER STREET PROCEED STRAIGHT TER TLE TAXI RANK. RETURN SAME ROUTE TO P1 SECTION7.	A ENTER M-SECTION 7, ORE, TURN LEFT AT STORE ENTER L SECTION EN SECTION 7 (L0 AND URN LEFT AT EYETHU SPITAL AND SECTION 6, DN 5 MADADENI HOSPITAL, VIA CRIPPLE CENTRE, GHT TURN LEFT, VIA FION PROCEED STRAIGHT SA NEW SETTLEMENT, T ENTER ALBERT E, PROCEED STRAIGHT ADBRO VEHICLE TESTING CENT TURN RIGHT AT HARDING STREET N LEFT AT KIRKLAND



### GAZETTE LGKZNG71-2018-JAN

Transport Province of KwaZulu-Natal

**REGION: ALL** 

12.11	FROM APPROVED TAXI RANK IN NEWCASTLE PROCEED STRAIGHT ACROSS TERMINUS STREET INTO VOORTREKKER STREET, TURN LEFT AT KIRKLAND STREET, TURN RIGHT AT ALLEN STREET PROCEED STRAIGHT, VIA ARBOR PARK SUBURB. TURN LEFT ENTER N11 ROAD, TURN RIGHT INTO P483 ROAD VIA OSIZWENI TO UTRECHT, TURN RIGHT AT UTRECHT ROAD INTERSECTION ENTER ROAD R34 ROAD. PROCEED STRAIGHT AT BLOOD RIVER PROCEED STRAIGHT ACROSS R33 ROAD ENTER P54 ROAD TO NQUTHU, TURN LEFT AT KWAGRACE SHOPPING CENTRE PROCEED STRAIGHT ON THAT ROAD ENTER MONDLO. TURN LEFT TO MONDLO TAXI RANK. RETURN SAME ROUTE TO NEWCASTLE.
12.12	FROM APPROVES TAXI RANK IN NEWCASTLE PROCEED STRAIGHT ACROSS TERMINUS STREET INTO VOORTREKKER STREET, TURN LEFT AT KIRKLAND STREET, TURN RIGHT AT ALLEN STREET PROCEED STRAIGHT, VIA ARBOR PARK SUBURB, TURN LEFT ENTER N11 ROAD THEN TURN RIGHT INTO P483 ROAD VIA OSIZWENI ROAD TO UTRECHT, TURN RIGHT AT UTRECHT ROAD INTERSECTION ENTER R34 ROAD. PROCEED STRAIGHT AT BLOOD RIVER CROSSROAD PROCEED ACROSS R33 ROAD ENTER P54 ROAD TO NQUTHU APPROVED TAXI RANK DESTINATION, RETURN SAME ROUTE TO NEWCASTLE.
12.13	FROM NEWCASTLE TAXI RANK, PROCEED STRAIGHT ACROSS TERMINUS STREET INTO VOORTREKKER STREET PROCEED STRAIGHT, TURN LEFT AT KIRKLAND STREET, TURN RIGHT AT ALLEN STREET PROCEED STRAIGHT VIA ARBOR PARK SUBURB, TURN LEFT ENTER N11 ROAD PROCEED STRAIGHT, TURN RIGHT INTO P483 VIA OSIZWENI TO UTRECHT, TURN RIGHT AT UTRECHT ROAD INTERSECTION ENTER R34 ROAD PROCEED STRAIGHT, TURN LEFT AT BLOOD RIVER ENTER R33 ROAD AND R34 PROCEED STRAIGHT TO VRYHEID, TURN LEFT AT STILWATER BP GARAGE PROCEED STRAIGHT ENTER R33 ROAD TO PAULPIETERSBURG TURN RIGHT AT KRUGER STREET PROCEED STRAIGHT ENTER PAULPIETERSBURG TAXI RANK. RETURN SAME ROUTE TO NEWCASTLE.
12.14	FROM NEWCASTLE TAXI RANK, PROCEED STRAIGHT ACROSS TERMINUS STREET INTO VOORTREKKER STREET PROCEED STRAIGHT, TURN LEFT AT KIRKLAND STREET, TURN RIGHT AT ALLEN STREET PROCEED STRAIGHT VIA ARBOR PARK SUBURB, TURN LEFT ENTER N11 ROAD PROCEED STRAIGHT, TURN RIGHT INTO P483 VIA OSIZWENI TO UTRECHT, TURN RIGHT AT UTRECHT ROAD INTERSECTION ENTER R34 ROAD PROCEED STRAIGHT, TURN LEFT AT BLOOD RIVER ENTER R33 ROAD AND R34 PROCEED STRAIGHT TO VRYHEID, TURN LEFT AT STILWATER BP GARAGE PROCEED STRAIGHT ENTER R33 ROAD TO PAULPIETERSBURG TURN RIGHT AT KRUGER STREET PROCEED STRAIGHT ENTER PAULPIETERSBURG TAXI RANK. RETURN SAME ROUTE TO NEWCASTLE.
12.15	FROM NEWCASTLE TAXI RANK PROCEED STRAIGHT ACROSS TERMINUS STREET TURN LEFT AT KIRKLAND STREET TURN RIGHT AT ALLEN STREET (MAIN STREET) PROCEED STRAIGHT TO ARBOR PARK SUBURB TURN LEFT ENTER N11 ROAD, PROCEED STRAIGHT TURN RIGHT INTO R483 TO OSIZWENI, UTRECHT TURN RIGHT AT UTRECHT ROAD INTERSECTION ENTER R34 ROAD PROCEED STRAIGHT TURN LEFT AT BLOODRIVER ROAD INTERSECTION ENTER R33 AND R34 PROCEED STRAIGHT TO STILWATER BP GARAGE TURN RIGHT AT CROSS ROAD BEFORE REACHING VRYHEID PROCEED ON R34 TO BHEKZULU TOWNSHIP ENTER R69 ROAD TO LOUWSBURG TURN LEFT AT ROAD INTERSECTION ENTER R66 ROAD TO MAGUDU, TURN LEFT ENTER N2 ROAD PROCEED STRAIGHT ENTER PONGOLA TAXI RANK RETURN SAME ROUTE TO NEWCASTLE.
12.16	FROM NEWCASTLE TAXI RANK ENTER TERMINUS STREET, TURN LEFT AT VOORTREKKER STREET TURN LEFT KIRKLAND STREET, TURN RIGHT INTO ALLEN STREET PROCEED STRAIGHT TO ARBOR PARK SUBURB, TURN RIGHT INTO N11 ROAD PROCEED STRAIGHT TO BALLENGICH TURN LEFT INTO R621 ROAD TO SKOBARIN SETTLEMENT PROCEED STRAIGHT TURN RIGHT ENTER DANNHAUSER TOWN TURN LEFT TO DANNHAUSER APPROVED TAXI RANK, RETURN WITH SAME ROUTE TO NEWCASTLE.

			<b>transport</b> Department: Transport Province of KwaZulu-Natal		LC	<b>GAZETTE</b> GKZNG71-2018-JAN EGION: ALL
1)	Ар	plication N	lumber: APP0095575	2)	Gazette Number: LGKZ	NG71-2018-JAN
3)	ID As	plicant: BNNO. 68062 sociation: SOCIATIO	55424081 EDENDALE ESIGODINI TAXI	4)	Applicant Address: PO BOX 267 EDENDALE, PMBURG KWA ZULU NATAL 3200	
5)			nce Holder: NOT APPLICABLE APPLICABLE	6)	Existing Licence Holde NOT APPLICABLE	r Address:
7)	Туј	pe of appli	cation: NEW OPERATING LICENCE	8)	Operating Licence Num LGKZN0403001563	nber:
9)	Ve	hicle Type	: MINIBUS	10)	1 X 15 (SEATED) + 0 (S	TANDING)
11)		gion: UMG	GUNGUNDLOVU			
12.1		EDENDAL RETEIF S FROM DE STREET L	IGODINI TERMINUS THROUGH GEORGE E ROAD RIGHT INTO LONGMARKET STF TREET TERMINAL. STINATION ALONG PIETERMARITZ STRI .EFT INTO EDENDALE ROAD TO MUNICII NI TERMINUS.	REET LEI EET LEF	T INTO RETIEF STREET	T TO DESTINATION AT
12.2		MUNICIPA LEFT AT F STREET. I LOOP STF	E ROUTE FROM GEORGETOWN LIBRAR AL ROAD 7 TO EDENDALE ROAD. RIGHT PIETERMARITZ STREET TO DESTINATIO FROM DESTINATION ALONG PIETERMAN REET LEFT INTO EDENDALE TO MUNICIN T GEORGETOWN LIBRARY TERMINUS.	INTO LO N AT AS RITZ STF	NGMARKET STREET LE MALLS CAR PARK SITE ( REET LEFT INTO WEST S	FT AT RETIEF STREET OFF PIETERMARITZ STREET. RIGHT INTO
12.3		INTO EDE PIETERM/ FROM DE STREET L	RMINUS AT ENHLAZATSHE THROUGH ( NDALE ROAD RIGHT AT LONGMARKET ARITZ STREET TO DESTINATION POINT STINATION ALONG PIETERMARITZ STRI LEFT AT EDENDALE ROAD TO MUNICIPA TSHE TERMINUS.	STREET AT ASM/ EET LEF	LEFT AT RETIEF STREE ALLS CAR PARK OFF PIE T INTO WEST STREET R	ET LEFT AT ETERMARITZ STREET. LIGHT AT LOOP
12.4		FROM SM MUNICIPA LEFT AT F FROM DE STREET L	O TO PIETERMARITZBURG. ERO TERMINUS AT WATERWORKS THR AL ROAD 7 TO EDENDALE ROAD RIGHT / PIETERMARITZ STREET TO DESTINATIO STINATION ALONG PIETERMARITZ STRI .EFT INTO EDENDALE ROAD TO MUNICII ERMINUS AT WATERWORKS.	AT LONG N AT AS EET LEF	MARKET STREET LEFT MAL'S CAR PARK OFF P T INTO WEST STREET R	AT RETIEF STREET IETERMARITZ STREET IGHT AT LOOP

		<b>transport</b> Department: Transport Province of KwaZulu-Natal			GAZETTE LGKZNG71-2018-JAN REGION: ALL
1)	Application N	Number: APP0095580	2)	Gazette Number: LG	KZNG71-2018-JAN
	Applicant: R ID NO. 63082 Association:		4)	Applicant Address: 906 CHRIS HANI RO/ NEW GERMANY PINETOWN KWA-ZULU NATAL 3610	AD
	Existing Lice ID NO. NOT A	nce Holder: NOT APPLICABLE APPLICABLE	6)	Existing Licence Hol NOT APPLICABLE	der Address:
7)	Type of appli	cation: NEW OPERATING LICENCE	8)	Operating Licence N	umber: NOTAVAILABLE
9)	Vehicle Type	: MINIBUS	10)	1 X 12 (SEATED) + 0	(STANDING)
11)	Region: DUR	BAN WEST			
12.1	FROM INC	CHANGA TO VRYHEID DIRECT RETURN			
12.2	from incha	nga ( Durban) to Bloemfontein and back			
12.3	FROM INC	CHANGA TO NKANDLA DIRECT AND RETUR	RN.		
12.4	from kwax	imba to Richards bay and return			
12.5	CONDITIONS: 1.PASSENGERS MAY BE PICKED UP AND/OR SET DOWN ONLY AT DESIGNATED TAXI RANK OR TAXI STOP, WHICH SHALL EXCLUDE BUS STOPS. 2.ON THE INBOUND TRIP TO DURBAN, PINETOWN AND PIETERMARITZBURG NO PASSENGERS MAY BE PICKED UP END ROUTE FROM ENTERING THE N3 OR M13, UNTIL REACHING THE DESTINATION TAXI RANK. 3.ON THE RETURN TRIP TO FREDVILLE, NO PASSENGERS MAY BE SET DOWN UNTIL LEAVING THE N3 OR M13 4.ENTRY OR RANKING ON PRIVATE PROPERTY IS NOT PERMITTED WITHOUT WRITTEN PERMISSION OF THE LANDLORD, A COPY OF WHICH MUST BE SUPPLIED TO THE BOARD. 5.WITHOUT HAVING ENTERED INTO AN AGREEMENT WITH OTHER OPERATORS ON A COMMON ROUTE, AS CONTEMPLATED BY SECTION 88(2)(B) OF ACT 22 OF 2000, THE PICKING UP OR SETTING DOWN OF PASSENGERS ON SUCH ROUTE IS NOT PERMITTED. A COPY OF SUCH AGREEMENT MUST BE SUPPLIED TO THE BOARD. 6.AT RANKS, WHETHER ON – STREET OR OFF – STREET, ONLY THE TAXIS THAT CAN BE ACCOMODATED IN THE DEMARCATED AREA MAY OCCUPY THE RANK, EXCESS VEHICLES MUST HOLD ELSEWHERE AT DESIGNATED HOLDING AREAS. 7.RANK PERMITS OR LETTERS OF AUTHORITY MUST BE PRODUCED IN RESPECT OF ALL RANKS IN MUNICIPAL AREAS, IN PARTICULAR MAJOR TOWNS AND CITIES SUCH AS PINETOWN, PIETERMARITZBURG AND DURBAN. 8.THE ALLOCATION OF ANY ROUTE OR PORTION OF A ROUTE IS SUBJECT TO THE CONDITION THAT IT HAS BEEN APPROVED AND ALLOCATED IN GOOD FAITH AND THAT SUCH ROUTE WILL BE INVALID SHOULD IT TRANSPIRE THAT THE ROUTE OR PORTION OF A ROUTE IS SUBJECT TO THE CONDITION THAT IT HAS BEEN APPROVED AND ALLOCATED IN IGOOD FAITH AND THAT SUCH ROUTE WILL BE INVALID SHOULD IT TRANSPIRE THAT THE ROUTE OR PORTION THEREOF WILL, OR HAS CAUSED CONFLICT DUE TO IT HAVING BEEN APPROVED BASED ON INCORRECT OR FALSE INFORMATION SUPPLIED TO THE BOARD OR AS A RESULT OF AN ERROR. IN SUCH INSTANCE THE OPERATING LICENCE MUST BE RETURNED TO THE BOARD FOR CORRECTION. 9.PICKING UP OR SETTING DOWN OF PASSENGERS ON THE N3 AND / OR NEAR THE PAVILLION SHOPPING CENTRE IS SPECIFICALLY FORBIDDEN. 10.THE VEHICLE MUST BE COVERED BY MOTOR VEHICLE INSURANCE				
12.6		EDVILLE TAXI ASSOCIATION TO POINTS W DOWN OF PASSENGERS EN ROUTE.	/ITHIN	PROVINCE OF KZN C	ONLY. NO PICKING UP OR



**transport**Department:



Transport Province of KwaZulu-Natal

REGION: ALL

12.7	FREDVILLE INCHANGA TO DURBAN FROM FREDVILLE TAXI RANK, TURN RIGHT INTO P1-3, TURN LEFT INTO P 245 LEFT INTO N3 AND PROCEED ALONG N3 TOWARDS DURBAN, PASS MARIANHILL TOLL PLAZA, LEFT INTO BEREA ROAD NORTH, DROPPING PASSENGERS, BECOMING OLD DUTCH ROAD, RIGHT INTO MARKET ROAD RIGHT INTO SERVICE ROAD BEHIND ENGLISH MARKET, JOIN UNIVERSITY AVENUE, RIGHT INTO LANCERS ROAD, LEFT INTO WILLS ROAD AND RANK AT APPROVED RANKS FOR WHICH RANK PERMITS HAVE BEEN ISSUED (500/289, 600/609) AND RETURN FROM WILLS ROAD, LEFT INTO LANCERS ROAD, LEFT INTO WARWICK AVENUE, LEFT INTO CANONGATE ROAD, RIGHT TO JOIN N3 AND DRIVE BACK AS PER THE FORWARD ROUTE IN REVERSE.
12.8	FROM FREDVILLE TAXI RANK, TURN RIGHT INTO P1-3, TURN LEFT INTO P245, TURN RIGHT INTO P385, PROCEED ALONG P385 TOWARDS HAMMARSDALE, TURN LEFT INTO KELLY ROAD AND RANK OUTSIDE BEE GEE AND RETURN ALONG THE SAME ROUTE TO FREDVILLE IN REVERSE.
12.9	FREDVILLE INCHANGA TO CATO RIDGE ABATTOIR FROM FREDVILLE TAXI RANK TURN RIGHT INTO P1-3/ R103 TURN RIGHT INTO P423/ EDDIE HAGAN DRIVE TOWARD CATO RIDGE ABATTOIR AND RANK AT THE ABATTOIR, RETURN ALONG THE SAME ROUTE TO FREDVILLE IN REVERSE.
12.10	FROM FREDVILLE TAXI RANK, TURN RIGHT INTO P1-3 / R103 PASS RADNOR CALTEX FILLING STATION, CATO RIDGE DROPPING PASSENGERS, RIGHT INTO N3, RIGHT INTO P418, RIGHT INTO P1-3, TURN AROUND AT CAMPERDOWN MAGISTRATE COURT PROCEED ALONG P1, REJOIN N3 AT UMLAAS ROAD TOWARDS PIETERMARITZBURG. FROM THE N3 TURN LEFT INTO OLD GREYTOWN ROAD/ CHURCH STREET, RIGHT INTO EAST STREET, LEFT INTO PIETERMARITZ STREET, RIGHT INTO PINE STREET, RIGHT INTO BERG STREET AND PROCEED TO THE TAXI RANK AT CORNER OF BERG AND RETIEF STREET AND RETURN INTO AND ALONG BERG STREET, RIGHT INTO EAST STREET, LEFT INTO OLD GREYTOWN ROAD, RIGHT INTO ON RAMP INTO AND ALONG THE N3 TOWARDS CAMPERDOWN AND FOLLOW THE FORWARD ROUTE IN REVERSE TO FREDVILLE.
12.11	<ul> <li>4. FREDVILLE INCHANGA TO HILLCREST</li> <li>4.1.FROM FREDVILLE TAXI RANK, TURN RIGHT INTO P1-3M, LEFT INTO P245, LEFT INTO N3, LEFT INTO M13, LEFT INTO KASSIER ROAD DROPPING PASSENGERS, RIGHT INTO OLD MAIN ROAD (R103)</li> <li>TOWARDS HILLCREST, LEFT INTO INANDA ROAD (M33), RIGHT INTO HILLCREST TAXI RANK AND RETURN ALONG THE SAME ROUTE TO FREDVILLE IN REVERSE.</li> <li>4.2 FROM FREDVILLE TAXI RANK, TURN LEFT INTO P1-3 PROCEED ALONG P1-3/ R103 TOWARDS HILLCREST PASS DRUMMOND, BOTHA'S HILL DROPPING PASSENGERS LEFT INTO INANDA ROAD, RIGHT INTO HILLCREST TAXI RANK AND RETURN ALONG THE SAME ROUTE TO FREDVILLE IN REVERSE.</li> </ul>
12.12	FROM FREDVILLE INCHANGA TO PINETOWN FROM FREDVILLE TAXI RANK, TURN RIGHT INTO P1-3, TURN LEFT INTO P245, LEFT INTO N3, LEFT INTO M13, PASS EMBERTON GILLITS, MAYTIME STORES, KLOOF DROPPING PASSENGERS PASS FIELDS HILL LEFT INTO OLD MAIN ROAD, RIGHT INTO ANDERSON ROAD INTO ANDERSON ROAD TAXI RANK AND RETURN ALONG THE SAME ROUTE TO FREDVILLE IN REVERSE.
12.13	FROM FREDVILLE AND EASTERN CAPE UMTATA DIRECT RETURN

			<b>transport</b> Department: Transport Province of KwaZulu-Natal			GAZETTE LGKZNG71-2018-JAN REGION: ALL
1)	Ар	plication N	Number: APP0095582	2)	Gazette Number: LG	KZNG71-2018-JAN
3)	ID As	NO. 89121	MAHLABATHINI-ULUNDI TRANS.	4)	Applicant Address: PO BOX 8100 ULUNDI 3838	
5)			ence Holder: NOT APPLICABLE APPLICABLE	6)	Existing Licence Hol NOT APPLICABLE	der Address:
7)	Ту	pe of appli	ication: NEW OPERATING LICENCE	8)	Operating Licence N LGKZN0803000782	umber:
9)	Ve	hicle Type	: MINIBUS	10)	1 X 12 (SEATED) + 0	(STANDING)
11)	Re	gion: ZUL	ULAND			
12.1		ALONG R DURBAN, TURN RIG STAMFOF UMHLANG	UNDI PLAZA TAXI RANK JOIN PRINCESS M 66 UNTIL JOINING DOKODWENI RAM PLAZ TURN LEFT INTO ALICE STREET AND OFF 6HT INTO OSBORNE TAXI RANK (DURBAN S RT HILL ROAD AND TURN RIGHT INTO ARG 3A RIDGE INTO N2 NORTH OR PROCEED V N. RETURN TO ULUNDI PLAZA TAXI RANK I	A STF -LOAI STATI YLE S VITH N	RAIGHT INTO N3. PRO D, TURN RIGHT UMNO ON) OFF-LOAD AND L STREET (M4) NORTH O M4 NORTH AND JOIN N	CEED ALONG N3 UNTIL GENI ROAD (R102) AND OAD, PROCEED WITH COAST, TURN LEFT INTO
12.2		ULUNDI TO EMPANGENI				
		HIGHWAY LOADING	UNDI PLAZA TAXI RANK JOIN PRINCESS M ( (R66) AND JOIN R34 AND TURN INTO BIYE , REJOIN R34 TO MAXWELL OLD TAXI RAN K USING THE SAME ROUTE.	ELA S	TREET TO OK TAXI RA	NK, OFFLOADING AND
12.3		ULUNDI T	O MELMOTH			
		HIGHWAY	UNDI PLAZA TAXI RANK JOIN PRINCESS M ′ (R66) AND JOIN R34, TURN LEFT TO MELN H TAXI RANK. RETURN TO ULUNDI PLAZA	NOTH	, TURN LEFT INTO VIC	TORIA STREET INTO
12.4		ULUNDI T	O NONGOMA			
		HIGHWAY	UNDI PLAZA TAXI RANK JOIN PRINCESS M /, TURN RIGHT INTO R66 AND PROCEED TO PLAZA TAXI RANK USING THE SAME ROUTE	ON C		
12.5		ULUNDI T	O MANDINI			
		JOINING I	UNDI PLAZA TAXI RANK JOIN PRINCESS M R102 AND TURN RIGHT PASSING GINGINDI D TO MANDINI PLAZA TAXI RANK. RETURN	LOVU	, TURN RIGHT INTO M	ANDINI ROAD AND
12.6		ULUNDI T	O NKANDLA			
		NORTH.	UNDI PLAZA TAXI RANK JOIN PRINCESS M TURN LEFT INTO NKANDLA ROAD AND PR( ETURN TO ULUNDI PLAZA TAXI RANK USIN	OCEE	D TO NKANDLA TAXI I	
12.7		ULUNDI T	O NQUTHU VAI BABANANGO			
		TO BABAI	UNDI PLAZA TAXI RANK JOIN PRINCESS M NANGO, OFF-LOAD AT BABANANGO TAXI F 'F-LOAD AND LAOD. RETURN BACK TO UL	RANK.	PROCEED ALONG R	68 TO NQUTHU TAXI

# **CONTINUES ON PAGE 258 - PART 3**

This gazette is also available free online at www.gpwonline.co.za



KwaZulu-Natal Province KwaZulu-Natal Provinsie

Isifundazwe saKwaZulu-Natali

## Provincial Gazette • Provinsiale Koerant • Igazethi Yesifundazwe


(Registered at the post office as a newspaper) • (As 'n nuusblad by die poskantoor geregistreer) (Irejistiwee njengephephandaba eposihhovisi)

### PIETERMARITZBURG

Vol. 12

25 JANUARY 2018 25 JANUARIE 2018 25 KUMASINGANA 2018 No. 1918

PART3 OF 3



		transport         Department:         Transport         Province of KwaZulu-Natal		GAZETTE LGKZNG71-2018-JAN REGION: ALL
1)	Applicatio	n Number: APP0095628	2)	Gazette Number: LGKZNG71-2018-JAN
3)	ID NO. 720 Associatio	T SHANGASE 08155591086 0n: UMHLANGA ROCKS DURBAN NG OCIATION	4) ORTH	Applicant Address: 50 ROMAN PLACE NEWLANDS EAST DURBAN KWA-ZULU NATAL 4360
5)	Existing Licence Holder: NOT APPLICABLE6)ID NO. NOT APPLICABLE			Existing Licence Holder Address: NOT APPLICABLE
7)	Type of ap	oplication: NEW OPERATING LICEN	CE 8)	Operating Licence Number: NOTAVAILABLE
9) 11)	-	<b>/pe:</b> MINIBUS TAXI REATER NORTH	10)	1 X 9-16 (SEATED) + 0 (STANDING)
12.1		Passover conferrance	<u> </u>	
12.2	NORTH INTO A ARMST TAXI R DRIVE WALNU	IWAY , LEFT INTO BEACHWAY, LEF UBREY DRIVE , LEFT INTO DAVID A RONG AVENUE, AND PROCEED TO ANK INTO ARMSTRONG AVENUE R LEFT INTO UMHLANGA ROCKS DR	T INTO KENSIN AVENUE , LEFT I D LA-LUCIA RAN RIGHT IN WILLIAI IVE, LEFT INTO ROAD, RIGHT IN	(RED HILL) ALONG BLACKBURN ROAD, INTO GTON DRIVE, INTO NEWPORT AVENUE, RIGHT INTO BREAMER AVENUE , RIGHT INTO IK, OPPOSITE LA-LUCIA MALL FROM LA-LUCIA M CAMPBELL DRIVE, LEFT INTO ADDISON NORTHWAY, INTO N.M.R AVENUE ,INTO NTO MARKET ROAD AND PROCEED TO RANK
12.3	3. FRO	M AN APPROVED TAXI RANK IN TA	NAGER WAY (U	MHLANGA) TO DURBAN.
	ROCKS RANK INTO K INTO V AVENL	S DRIVE, LEFT INTO ADDISON DRIV NTO ARMSTRONG AVENUE , LEFT ENSINGTON DRIVE , RIGHT INTO E VALNUT ROAD , RIGHT INTO ORDIN	YE, PROCEED TO INTO WILLIAM ( BEACH WAY, LE JANCE ROAD, IN	D LIGHTHOUSE ROAD RIGHT INTO UMHLANGA O LA-LUCIA TAXI RANK, FROM LA LUCIA TAXI CAMPBELL DRIVE, INTO NEWPORT AVENUE, FT INTO NORTHWAY, INTO N.M.R AVENUE, ITO LEOPOLD STREET, RIGHT INTO WARWICK ANK ON CENTENARY ROAD AND RETURN
12.4	4. FRO	M AN APPROVED TAXI RANK IN UM	IHLANGA TO AN	I APPROVED TAXI RANK IN DURBAN.
	UMHLA INTO A AVENU BREAN AVENU BLACK	ANGA ROCKS DRIVE, LEFT INTO AD RMSTRONG AVENUE AND PROCE IE AND PROCEED TO LA LUCIA TAX IAR AVENUE , RIGHT INTO DAVID A IE , INTO KENSINGTON DRIVE, RIG BURN ROAD, AND LEFT INTO NOR	DDISON DRIVE, L ED TO LA LUCIA KI RANK, BACK I AVENUE, RIGHT HT INTO BEACH THCOAST ROAE	T INTO LIGHTHOUSE ROAD, RIGHT INTO LEFT INTO WILLIAM CAMPBELL DRIVE, RIGHT TAXI RANK, BACK INTO ARMSTRONG NTO ARMSTONG AVENUE, LEFT INTO INTO AUBREY DRIVE, LEFT INTO NEWPORT IWAY, RIGHT INTO NORTHWAY, INTO D INTO UMGENI ROAD, RIGHT INTO LEOPOLD D TO THE RANK IN CENTENARY ROAD.
12.5	5. FRO	M AN APPROVED TAXI RANK IN UM	IHLANGA ROCK	S.
	LEFT II PROTL UMHLA COAST	NTO LAGOON DRIVE4, LEFT INTO N AND DRIVE , INTO HERALD, LEFT I NGA ROCKS DRIVE , RIGHT INTO N ROAD, INTO UMGENI ROAD, RIGH ENTENARY ROAD , TURN RIGHT A	NEWLANDS DRI\ NTO CAMPBELL NORTHWAY , IN IT INTO LEOPOL	DURBAN INTO DURBAN, INTO TANAGER WAY, /E, RIGHT INTO PARK DRIVE, LEFT INTO . DRIVE, RIGHT INTO HERRWOOD DRIVE, INTO TO BLACK BURN ROAD, LEFT INTO NORTH .D STREET, RIGHT INTO WARWICK AVENUE, TO THE RANK ON CENTENARY ROAD. RETURN
12.6	6. FRO	M AN APPROVED TAXI RANK IN UM	IHALNGA ROCK	S
	LAGOO M4 , IN WARW	ON DRIVE, RIGHT INTO LIGHTHOUS TO STANGER STREET, RIGHT INTO	E ROADS, LEFT O ORDANANCE F	OURBAN, INTO TANAGER WAY, RIGHT INTO TINTO THE M4 , ALONG THE M4 , ALONG THE ROAD , INTO LEOPOLD STEET, RIGHT INTO HT AND PROCEED TO THE RANK ON

		transport		GAZETTE
02		Department:		LGKZNG71-2018-JAN
		Transport		REGION: ALL
A SISTER	ANE SAUL	Province of KwaZulu-Natal		REGION. ALL
12.7	WITHIN T	HE PROVINCE OF KZN ONLY		XI RANK TO POINTS
			OF PASSENGERS ON ROUTE.	
12.8	FROM TA NMR AVE INTO KEN ADDISON RETURN INTO KEN	XI RANK ON MARKET ROAD, NUE, LEFT INTO STANGER S SINGTON DRIVE, INTO NEW DRIVE, AND CONTINUE TO ALONG ADDISON DRIVE , RIG	GHT INTO WILLIAM CAMPBELL DRIVE , II TO MARGARET MAYTOM AVENUE AND F	ORT ROAD, LEFT INTO HT INTO BEACHWAY, LEFT LL DRIVE, LEFT INTO NTO NEWPORT AVENUE ,
12.9	INTO LAG (M12), RIC GATEWA RIGHT IN STREET (	OON DRIVE, RIGHT INTO LIC GHT INTO CENTENARY BOUL Y TAXI RANK RIGHT INTO GA TO WICKS STREET, LEFT INT NO.135) AND RETURN	ALANGA ROCKS (NO 520-529) RIGHT IN GHTHOUSE ROAD PROCEED INTO UMHA VARD LEFT INTO TWILIGHT DRIVE, INTO TEWAY DRIVE, LEFT INTO MILLENIUM V TO IRELAND STREET TO APPROVED TA TTING DOWN OF PASSENGERS ALONG	ALANGA ROCKS DRIVE O GATE WAY DRIVE INTO VAY LEFT INTO M41, R102, XI RANK IN IRELAND
	RIGHT IN DRIVE(M1 INTO M27 (NO.135)II	TO LAGOON DRIVE RIGHT IN 2)TURN RIGHT INTO M41 TU (WEST) INTO IRELAND STRI N VERULAM AND RETURN.	M APPROVED TAXI RANK IN UMHALANG ITO LIGHTHOUSE ROAD PROCEED INTC IRN RIGHT INTO N2 (NORTH EXIT 190), T EETPROCEED TO APPROVED TAXI RAN	) UMHALANGA ROCKS TURN LEFT AT EXIT 190 K IN IRELAND STREET
	INTO LAG (M12), RIC	OON DRIVE, RIGHT INTO LIC GHT INTO M41 INTO R10.TUR	ALANGA ROCKS (NO 520-529) RIGHT IN GHTHOUSE ROAD PROCEED INTO UMH IN LEFT INTO LINK ROAD, RIGHT INTO F IPPOSITE MOUNT EDGECOMBE HOTEL	ALANGA ROCKS DRIVE LANDERS DRIVE INTO
	INTO LAG (M12), RIC	OON DRIVE, RIGHT INTO LIC GHT INTO M4 (NORTH)PROC	LANGA ROCKS (NO 520-529) RIGHT INT( GHT HOUSE ROAD, PROCEED INTO UM EED NORTH UNTIL WE REACH M27, TUR ET INTO IRELAND STREET TAXI RANK (N	ALANGA ROCKS DRIVE
	RESTRIC	FION: NO PICKING UP OR SE	TTING DOWN OF PASSENGERS ALONG	THE ROUTE.
	INTO LAG (M12),RIG RANK.	OON DRIVE, RIGHT INTO LIC HT INTO M4 NORTH, LEFT S	ALANGA ROCKS (NO 520-529) RIGHT IN GHTHOUSE ROAD PROCEED INTO UMH/ IBAYA CIRCLE INTO SIBAYA DRIVE INTO	ALANGA ROCKS DRIVE SIBAYA CASINO TAXI
	RESTRIC	TION: NO PICKING UP OR SE	TTING DOWN OF PASSENGERS ALONG	THE ROUTE.

## MUNICIPAL NOTICES • MUNISIPALE KENNISGEWINGS

#### **MUNICIPAL NOTICE 2 OF 2018**



RESOLUTION ON LEVYING PROPERTY RATES IN TERMS OF SECTION 14 OF THE LOCAL GOVERNMENT: MUNICIPAL PROPERTY RATES ACT, 2004. (ACT NO. 6 of 2004). MUNICIPAL RESOLUTION NO: MAPCO: 131/13/17

#### MAPHUMULO LOCAL MUNICIPALITY

RESOLUTION LEVYING PROPERTY RATES FOR THE FINANCIAL YEAR 1 JULY 2017 TO 30 JUNE 2018.

Notice is hereby given in terms of section 14(1) and (2) of the Local Government: Municipal Property Rates Act, 2004; that the Council resolved by way of council resolution taken on **30 May 2017**, to levy the rates on property reflected in the schedule below with effect from 1 July 2017.

No	category	Cent amount in the Rand rate determined
		for the property category
1	Commercial and business properties	R0.03
2	Sate owned/Government properties	R0.05
3	Public infrastructure properties	R0.03
4	Residential properties	R0.00
5	Public benefit organisation properties	R0.01
6	Mining properties	R0.04
7	Farming and agriculture properties	R0.25
8	Vacant sites	R0.04

Full details of the Council resolution and rebates, reductions and exclusions specific to each category of owners of properties or owners of a specific category of properties as determined through criteria in the municipality's rates policy are available for inspection on the municipality's offices, website (www.maphumulo.gov.za) and public libraries.

MR C. S Mhlongo

DESIGNATION: ACTING MUNICIPAL MANAGER

TEL: 032 481 4500

18–25

This gazette is also available free online at www.gpwonline.co.za

Printed by and obtainable from the Government Printer, Bosman Street, Private Bag X85, Pretoria, 0001. Contact Centre Tel: 012-748 6200. eMail: info.egazette@gpw.gov.za Publications: Tel: (012) 748 6053, 748 6061, 748 6065