

KwaZulu-Natal Province KwaZulu-Natal Provinsie

Isifundazwe saKwaZulu-Natali

Provincial Gazette • Provinsiale Koerant • Igazethi Yesifundazwe


(Registered at the post office as a newspaper) • (As 'n nuusblad by die poskantoor geregistreer) (Irejistiwee njengephephandaba eposihhovisi)

PIETERMARITZBURG

Vol. 12

15 FEBRUARY 2018 15 FEBRUARIE 2018 15 KUNHLOLANJA 2018 No. 1926

PART1 OF 2



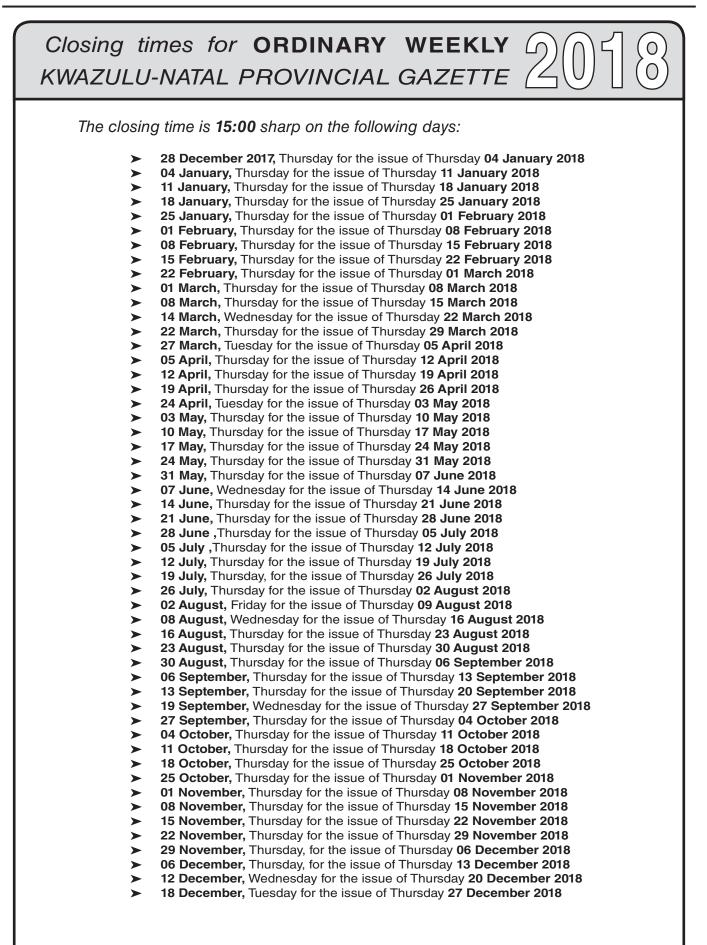
IMPORTANT NOTICE:

THE GOVERNMENT PRINTING WORKS WILL NOT BE HELD RESPONSIBLE FOR ANY ERRORS THAT MIGHT OCCUR DUE TO THE SUBMISSION OF INCOMPLETE / INCORRECT / ILLEGIBLE COPY.

NO FUTURE QUERIES WILL BE HANDLED IN CONNECTION WITH THE ABOVE.

CONTENTS

		Gazette	Page
		No.	No.
	GENERAL NOTICES • ALGEMENE KENNISGEWINGS		
6	KwaZulu-Natal Gaming and Betting Act (8/2010): Various applications	1926	11
6	KwaZulu-Natal Wet op Dobbelary en Weddery (8/2010): Verskeie aansoeke	1926	12
	PROVINCIAL NOTICES • PROVINSIALE KENNISGEWINGS		
9	Inkosi Langalibalele Local Municipality: By-laws	1926	14
10	National Environmental Management: Protected Areas (57/2003): Re-declaration of the uKhahlamba	1926	93
7	Drakensberg Park World Heritage Site (UDPWHS) as a 'nature reserve' Road Carrier Permits: KwaZulu-Natal	1926	93 94
	MUNICIPAL NOTICES • MUNISIPALE KENNISGEWINGS		
5	Local Government: Municipal Property Rates Act, 2004: Ndwedwe Local Muncipality: Municipal Property Rates By-laws; and Resolution Levying Property Rates for the financial year 1 July 2017 to 30 June 2018	1926	241
6	KwaZulu-Natal Spatial Planning and Land Use Management Act (16/2013): Inkosi Langalibalele Municipality Spatial Planning and Land Use Management By-Law, 2017: Appointment of members to the Inkosi	1020	241
	Langalibalele Local Municipality Municipal Planning Tribunal	1926	245



LIST OF TARIFF RATES FOR PUBLICATION OF NOTICES COMMENCEMENT: 1 APRIL 2016

NATIONAL AND PROVINCIAL

Notice sizes for National, Provincial & Tender gazettes 1/4, 2/4, 3/4, 4/4 per page. Notices submitted will be charged at R1000 per full page, pro-rated based on the above categories.

Pricing for National, Provincial - Variable Priced Notices			
Notice Type Page Space M		New Price (R)	
Ordinary National, Provincial	1/4 - Quarter Page	250.00	
Ordinary National, Provincial	2/4 - Half Page	500.00	
Ordinary National, Provincial	3/4 - Three Quarter Page	750.00	
Ordinary National, Provincial	4/4 - Full Page	1000.00	

EXTRA-ORDINARY

All Extra-ordinary National and Provincial gazette notices are non-standard notices and attract a variable price based on the number of pages submitted.

The pricing structure for National and Provincial notices which are submitted as **Extra ordinary submissions** will be charged at **R3000** per page.

The **Government Printing Works** (**GPW**) has established rules for submitting notices in line with its electronic notice processing system, which requires the use of electronic *Adobe* Forms. Please ensure that you adhere to these guidelines when completing and submitting your notice submission.

CLOSING TIMES FOR ACCEPTANCE OF NOTICES

- 1. The *Government Gazette* and *Government Tender Bulletin* are weekly publications that are published on Fridays and the closing time for the acceptance of notices is strictly applied according to the scheduled time for each gazette.
- 2. Please refer to the Submission Notice Deadline schedule in the table below. This schedule is also published online on the Government Printing works website <u>www.gpwonline.co.za</u>

All re-submissions will be subject to the standard cut-off times. **All notices received after the closing time will be rejected**.

Government Gazette Type	Publication Frequency	Publication Date	Submission Deadline	Cancellations Deadline
National Gazette	Weekly	Friday	Friday 15h00 for next Friday	Tuesday, 15h00 - 3 days prior to publication
Regulation Gazette	Weekly	Friday	Friday 15h00, to be published the following Friday	Tuesday, 15h00 - 3 days prior to publication
Petrol Price Gazette	As required	First Wednesday of the month	One week before publication	3 days prior to publication
Road Carrier Permits	Weekly	Friday	Thursday 15h00, to be published the following Friday	3 days prior to publication
Unclaimed Monies (justice, labour or lawyers)	January / As required 2 per year	Any	15 January / As required	3 days prior to publication
Parliament (acts, white paper, green paper)	As required	Any		3 days prior to publication
Manuals	As required	Any	None	None
State of Budget (National Treasury)	Monthly	Any	7 days prior to publication	3 days prior to publication
Legal Gazettes A, B and C	Weekly	Friday	One week before publication	Tuesday, 15h00 - 3 days prior to publication
Tender Bulletin	Weekly	Friday	Friday 15h00 for next Friday	Tuesday, 15h00 - 3 days prior to publication
Gauteng	Weekly	Wednesday	Two weeks before publication	3 days after submission deadline
Eastern Cape	Weekly	Monday	One week before publication	3 days prior to publication
Northern Cape	Weekly	Monday	One week before publication	3 days prior to publication
North West	Weekly	Tuesday	One week before publication	3 days prior to publication
KwaZulu-Natal	Weekly	Thursday	One week before publication	3 days prior to publication
Limpopo	Weekly	Friday	One week before publication	3 days prior to publication
Mpumalanga	Weekly	Friday	One week before publication	3 days prior to publication
Gauteng Liquor License Gazette	Monthly	Wednesday before the First Friday of the month	Two weeks before publication	3 days after submission deadline
Northern Cape Liquor License Gazette	Monthly	First Friday of the month	Two weeks before publication	3 days after submission deadline
National Liquor License Gazette	Monthly	First Friday of the month	Two weeks before publication	3 days after submission deadline
Mpumalanga Liquor License Gazette	2 per month	Second & Fourth Friday	One week before	3 days prior to publication

EXTRAORDINARY GAZETTES

3. *Extraordinary Gazettes* can have only one publication date. If multiple publications of an *Extraordinary Gazette* are required, a separate Z95/Z95Prov *Adobe* Forms for each publication date must be submitted.

NOTICE SUBMISSION PROCESS

- 4. Download the latest *Adobe* form, for the relevant notice to be placed, from the **Government Printing Works** website <u>www.gpwonline.co.za</u>.
- 5. The *Adobe* form needs to be completed electronically using *Adobe Acrobat / Acrobat Reader*. Only electronically completed *Adobe* forms will be accepted. No printed, handwritten and/or scanned *Adobe* forms will be accepted.
- 6. The completed electronic *Adobe* form has to be submitted via email to <u>submit.egazette@gpw.gov.za</u>. The form needs to be submitted in its original electronic *Adobe* format to enable the system to extract the completed information from the form for placement in the publication.
- 7. Every notice submitted **must** be accompanied by an official **GPW** quotation. This must be obtained from the *eGazette* Contact Centre.
- 8. Each notice submission should be sent as a single email. The email **must** contain **all documentation relating to a particular notice submission**.
 - 8.1. Each of the following documents must be attached to the email as a separate attachment:
 - 8.1.1. An electronically completed Adobe form, specific to the type of notice that is to be placed.
 - 8.1.1.1. For National *Government Gazette* or *Provincial Gazette* notices, the notices must be accompanied by an electronic Z95 or Z95Prov *Adobe* form
 - 8.1.1.2. The notice content (body copy) **MUST** be a separate attachment.
 - 8.1.2. A copy of the official **Government Printing Works** quotation you received for your notice . (*Please see Quotation section below for further details*)
 - 8.1.3. A valid and legible Proof of Payment / Purchase Order: **Government Printing Works** account customer must include a copy of their Purchase Order. **Non-Government Printing Works** account customer needs to submit the proof of payment for the notice
 - 8.1.4. Where separate notice content is applicable (Z95, Z95 Prov and TForm 3, it should **also** be attached as a separate attachment. (*Please see the Copy Section below, for the specifications*).
 - 8.1.5. Any additional notice information if applicable.
- 9. The electronic *Adobe* form will be taken as the primary source for the notice information to be published. Instructions that are on the email body or covering letter that contradicts the notice form content will not be considered. The information submitted on the electronic *Adobe* form will be published as-is.
- 10. To avoid duplicated publication of the same notice and double billing, Please submit your notice ONLY ONCE.
- 11. Notices brought to **GPW** by "walk-in" customers on electronic media can only be submitted in *Adobe* electronic form format. All "walk-in" customers with notices that are not on electronic *Adobe* forms will be routed to the Contact Centre where they will be assisted to complete the forms in the required format.
- 12. Should a customer submit a bulk submission of hard copy notices delivered by a messenger on behalf of any organisation e.g. newspaper publisher, the messenger will be referred back to the sender as the submission does not adhere to the submission rules.

QUOTATIONS

- 13. Quotations are valid until the next tariff change.
 - 13.1. Take note: GPW's annual tariff increase takes place on 1 April therefore any quotations issued, accepted and submitted for publication up to 31 March will keep the old tariff. For notices to be published from 1 April, a quotation must be obtained from GPW with the new tariffs. Where a tariff increase is implemented during the year, GPW endeavours to provide customers with 30 days' notice of such changes.
- 14. Each quotation has a unique number.
- 15. Form Content notices must be emailed to the eGazette Contact Centre for a quotation.
 - 15.1. The *Adobe* form supplied is uploaded by the Contact Centre Agent and the system automatically calculates the cost of your notice based on the layout/format of the content supplied.
 - 15.2. It is critical that these *Adobe* Forms are completed correctly and adhere to the guidelines as stipulated by **GPW**.

16. APPLICABLE ONLY TO GPW ACCOUNT HOLDERS:

- 16.1. GPW Account Customers must provide a valid GPW account number to obtain a quotation.
- 16.2. Accounts for **GPW** account customers **must** be active with sufficient credit to transact with **GPW** to submit notices.
 - 16.2.1. If you are unsure about or need to resolve the status of your account, please contact the GPW Finance Department prior to submitting your notices. (If the account status is not resolved prior to submission of your notice, the notice will be failed during the process).

17. APPLICABLE ONLY TO CASH CUSTOMERS:

- 17.1. Cash customers doing **bulk payments** must use a **single email address** in order to use the **same proof of payment** for submitting multiple notices.
- 18. The responsibility lies with you, the customer, to ensure that the payment made for your notice(s) to be published is sufficient to cover the cost of the notice(s).
- 19. Each quotation will be associated with one proof of payment / purchase order / cash receipt.
 - 19.1. This means that the quotation number can only be used once to make a payment.

COPY (SEPARATE NOTICE CONTENT DOCUMENT)

- 20. Where the copy is part of a separate attachment document for Z95, Z95Prov and TForm03
 - 20.1. Copy of notices must be supplied in a separate document and may not constitute part of any covering letter, purchase order, proof of payment or other attached documents.

The content document should contain only one notice. (You may include the different translations of the same notice in the same document).

20.2. The notice should be set on an A4 page, with margins and fonts set as follows:

Page size = A4 Portrait with page margins: Top = 40mm, LH/RH = 16mm, Bottom = 40mm; Use font size: Arial or Helvetica 10pt with 11pt line spacing;

Page size = A4 Landscape with page margins: Top = 16mm, LH/RH = 40mm, Bottom = 16mm; Use font size: Arial or Helvetica 10pt with 11pt line spacing;

CANCELLATIONS

- 21. Cancellation of notice submissions are accepted by GPW according to the deadlines stated in the table above in point 2. Non-compliance to these deadlines will result in your request being failed. Please pay special attention to the different deadlines for each gazette. Please note that any notices cancelled after the cancellation deadline will be published and charged at full cost.
- 22. Requests for cancellation must be sent by the original sender of the notice and must accompanied by the relevant notice reference number (N-) in the email body.

AMENDMENTS TO NOTICES

23. With effect from 01 October 2015, **GPW** will not longer accept amendments to notices. The cancellation process will need to be followed according to the deadline and a new notice submitted thereafter for the next available publication date.

REJECTIONS

- 24. All notices not meeting the submission rules will be rejected to the customer to be corrected and resubmitted. Assistance will be available through the Contact Centre should help be required when completing the forms. (012-748 6200 or email info.egazette@gpw.gov.za). Reasons for rejections include the following:
 - 24.1. Incorrectly completed forms and notices submitted in the wrong format, will be rejected.
 - 24.2. Any notice submissions not on the correct Adobe electronic form, will be rejected.
 - 24.3. Any notice submissions not accompanied by the proof of payment / purchase order will be rejected and the notice will not be processed.
 - 24.4. Any submissions or re-submissions that miss the submission cut-off times will be rejected to the customer. The Notice needs to be re-submitted with a new publication date.

APPROVAL OF NOTICES

- 25. Any notices other than legal notices are subject to the approval of the Government Printer, who may refuse acceptance or further publication of any notice.
- 26. No amendments will be accepted in respect to separate notice content that was sent with a Z95 or Z95Prov notice submissions. The copy of notice in layout format (previously known as proof-out) is only provided where requested, for Advertiser to see the notice in final Gazette layout. Should they find that the information submitted was incorrect, they should request for a notice cancellation and resubmit the corrected notice, subject to standard submission deadlines. The cancellation is also subject to the stages in the publishing process, i.e. If cancellation is received when production (printing process) has commenced, then the notice cannot be cancelled.

GOVERNMENT PRINTER INDEMNIFIED AGAINST LIABILITY

- 27. The Government Printer will assume no liability in respect of-
 - 27.1. any delay in the publication of a notice or publication of such notice on any date other than that stipulated by the advertiser;
 - 27.2. erroneous classification of a notice, or the placement of such notice in any section or under any heading other than the section or heading stipulated by the advertiser;
 - 27.3. any editing, revision, omission, typographical errors or errors resulting from faint or indistinct copy.

LIABILITY OF ADVERTISER

28. Advertisers will be held liable for any compensation and costs arising from any action which may be instituted against the Government Printer in consequence of the publication of any notice.

CUSTOMER INQUIRIES

Many of our customers request immediate feedback/confirmation of notice placement in the gazette from our Contact Centre once they have submitted their notice – While **GPW** deems it one of their highest priorities and responsibilities to provide customers with this requested feedback and the best service at all times, we are only able to do so once we have started processing your notice submission.

GPW has a 2-working day turnaround time for processing notices received according to the business rules and deadline submissions.

Please keep this in mind when making inquiries about your notice submission at the Contact Centre.

- 29. Requests for information, quotations and inquiries must be sent to the Contact Centre ONLY.
- 30. Requests for Quotations (RFQs) should be received by the Contact Centre at least **2 working days** before the submission deadline for that specific publication.

PAYMENT OF COST

- 31. The Request for Quotation for placement of the notice should be sent to the Gazette Contact Centre as indicated above, prior to submission of notice for advertising.
- 32. Payment should then be made, or Purchase Order prepared based on the received quotation, prior to the submission of the notice for advertising as these documents i.e. proof of payment or Purchase order will be required as part of the notice submission, as indicated earlier.
- 33. Every proof of payment must have a valid **GPW** quotation number as a reference on the proof of payment document.
- 34. Where there is any doubt about the cost of publication of a notice, and in the case of copy, an enquiry, accompanied by the relevant copy, should be addressed to the Gazette Contact Centre, **Government Printing Works**, Private Bag X85, Pretoria, 0001 email: <u>info.egazette@gpw.gov.za</u> before publication.
- 35. Overpayment resulting from miscalculation on the part of the advertiser of the cost of publication of a notice will not be refunded, unless the advertiser furnishes adequate reasons why such miscalculation occurred. In the event of underpayments, the difference will be recovered from the advertiser, and future notice(s) will not be published until such time as the full cost of such publication has been duly paid in cash or electronic funds transfer into the **Government Printing Works** banking account.
- 36. In the event of a notice being cancelled, a refund will be made only if no cost regarding the placing of the notice has been incurred by the **Government Printing Works**.
- 37. The **Government Printing Works** reserves the right to levy an additional charge in cases where notices, the cost of which has been calculated in accordance with the List of Fixed Tariff Rates, are subsequently found to be excessively lengthy or to contain overmuch or complicated tabulation.

PROOF OF PUBLICATION

- 38. Copies of any of the *Government Gazette* or *Provincial Gazette* can be downloaded from the **Government Printing Works** website <u>www.gpwonline.co.za</u> free of charge, should a proof of publication be required.
- 39. Printed copies may be ordered from the Publications department at the ruling price. The **Government Printing Works** will assume no liability for any failure to post or for any delay in despatching of such *Government Gazette*(s).

GOVERNMENT PRINTING WORKS CONTACT INFORMATION

Physical Address:	Postal Address:	GPW Banking Details:
Government Printing Works	Private Bag X85	Bank: ABSA Bosman Street
149 Bosman Street	Pretoria	Account No.: 405 7114 016
Pretoria	0001	Branch Code: 632-005
For Gazette and Notice submissi	ons: Gazette Submissions:	E-mail: submit.egazette@gpw.gov.za
For queries and quotations, contact: Gazette Contact Centre:		E-mail: info.egazette@gpw.gov.za
		Tel: 012-748 6200
Contact person for subscribers:	Mrs M. Toka:	E-mail: subscriptions@gpw.gov.za
		Tel: 012-748-6066 / 6060 / 6058
		Fax: 012-323-9574

GENERAL NOTICES • ALGEMENE KENNISGEWINGS

NOTICE 6 OF 2018

KWAZULU-NATAL GAMING AND BETTING BOARD

PUBLIC HEARINGS FOR APPLICATIONS

In terms of section 37 read with Regulation 21 of the KwaZulu-Natal Gaming and Betting Act, 2010 (Act No. 08 of 2010), notice is hereby given that public hearings for the undermentioned applications will be held on 21 February 2018 at The Royal Hotel, 267 Anton Lembede Street, Durban, at 10:00.

1. APPLICATION IN TERMS OF SECTION 46 OF THE KWAZULU-NATAL GAMING AND BETTING ACT, 2010 (ACT NO. 8 OF 2010) FOR CERTIFICATE OF SUITABILITY. THE APPLICATION IS MENTIONED BELOW:

Applicant	Address
Bidvest Protea Coin (Pty) Ltd	123 Sandile Thusi Road Greyville Durban

2. APPLICATION FOR RELOCATION OF BETTING PREMISES IN TERMS OF SECTION 44 OF KWAZULU-NATAL GAMING & BETTING ACT 08 OF 2010 AS AMENDED.

APPLICANT	CURRENT LOCATION OF PREMISES	PROPOSED LOCATION OF PREMISES
Track and Ball (Pty) Ltd	Savera Hotel, 17 Oak Avenue, Kharwastan, Chatsowrth, Durban	Shop F201, Umlazi Mega City, 50 Griffiths Mxenge Highway, Umlazi, Durban

KENNISGEWING 6 VAN 2018

KWAZULU-NATAL DOBBELARY EN WEDDERY RAAD

KENNISGEWING VAN OPENBARE AANHOOR

Ingevolge van artikel 37 saamgelees met Regulasie 21 van die KwaZulu-Natal Wet op Dobbelary en Weddery, 2010 (Wet No. 8 van 2010), dat 'n openbare aanhoor vir die ondervermelde aansoeke gehou sal word om 10:00 op, 21 Februarie 2018 by Royal Hotel, 267 Anton Lembede Street, Durban.

1. AANSOEK INGEVOLGE ARTIKEL 46 VAN DIE KWAZULU-NATAL SPELETJIES EN WEDDERY WET, 2010 (WET NO. 8 VAN 2010) VIR SERTIFIKAAT VAN GESKIKTHEID. DIE AANSOEK WORD HIERONDER GENOEM:

Applikaant	Adres
Bidvest Protea Coin (Edms) Bpk	123 Sandile Thusi Road Greyville Durban

2. AANSOEK OM HERVESTIGING VAN WEDDERY PERSEEL INGEVOLGE ARTIKEL 44 VAN KWAZULU-NATAL DOBBELARY EN WEDDERY RAAD VAN 08 2010.

APPLICANT	HUIDIGE ADRES	VOORGESTELDE ADRES
Track And Ball (Pty) Ltd	Savera Hotel, 17 Oak Avenue, Kharwastan, Chatsowrth, Durban	Shop F201, Umlazi Mega City, 50 Griffiths Mxenge Highway, Umlazi, Durban

IBHODI YEZOKUGEMBULA YAKWAZULU-NATALI

ISAZISO NGESIGCAWU SOKULALELWA KWEZICELO EZAMUKELIWE

Ngokwezinhlinzeko zesigaba 37 kanye nokomthethonqubo 21 wezokuGembula nokuBheja waKwaZulu-Natali, (uMthetho No. 08 ka 2010), ngalokhu lapha kunikezelwa isaziso sokuthi inkundla yomphakathi yezicelo ezilandelayo izobanjwa ngolwesine zingu – 21 kuNhlolanja 2018, e Royal Hotel, 267 Anton Lembede Street, Durban, ngo 10:00.

1. ISICELO NGOKOMTHETHO 46 WEZOKUGEMBULA WAKWAZULU-NATALI KA 2010 SOKUBHALISA ISITIFIKETI SOKUFANELEKA. NGOKWESICELO ESIBHALWE NGEZANSI:

Umfakisiceio	lkheli
Bidvest Protea Coin (Pty) Ltd	123 Sandile Thusi Road Greyville Durban

2. ISICELO ESAMUKELIWE SOKUSHINTSHWA KWENDAWO YOKUSEBENZELA NGOKOMTHETHO 44 WEZOKUGEMBULA WAKWAZULU-NATALI KA 2010.

UMFAKISICELO	INDAWO YOKUSEBENZELA YAMANJE	INDAWO OKUZOTHUTHELWA KUYONA
Track And Ball (Pty) Ltd	Savera Hotel, 17 Oak Avenue, Kharwastan, Chatsowrth, Durban	Shop F201, Umlazi Mega City, 50 Griffiths Mxenge Highway, Umlazi, Durban

PROVINCIAL NOTICES • PROVINSIALE KENNISGEWINGS

PROVINCIAL NOTICE 9 OF 2018

INKOSI LANGALIBALELE LOCAL MUNICIPALITY		
Policy Name		
Policy Number		
Status (1 st Draft)	DRAFT	
Date	10 AUGUST 2017	
Council Resolution		
Date Approved		
Date Last Amended	NEWLY ESTABLISHED BY-LAW	
Date for Next Review		
Date Published on Internet		

CHILD CARE FACILITIES BY-LAW, 2017

To require the operators of child care facilities to be licensed; to set out requirements for the premises on which child care facilities are operated; to regulate certain services provided at child care facilities; to provide for the safety and medical care of children in child care facilities; to impose record keeping and other administrative requirements on operators; to prohibit certain conduct; to create offences and penalties; to provide for the withdrawal of licences; to provide for the repeal of laws and savings; and to provide for matters incidental thereto.

PREAMBLE

WHEREAS everyone has the right to an environment that is not harmful to their health or well-being in terms of section 24(a) of the Constitution;

WHEREAS in terms of section 152(d) of the Constitution, one of the objects of the Inkosi Langalibalele Local Municipal council is the promotion of a safe and healthy environment;

WHEREAS there is a need to regulate child care facilities within the area of jurisdiction of the Inkosi Langalibalele Local Municipality in order to ensure the well-being and safety of children;

WHEREAS the Inkosi Langalibalele Local Municipal council has the competence in terms of Part B of Schedule 4 of the Constitution to control child care facilities;

AND WHEREAS the Inkosi Langalibalele Local Municipal council has competence, in terms of the section 156 (2) of the Constitution of the Republic of South Africa, to make and administer by-laws for the effective administration of the matters which it has the right to administer;

NOW THEREFORE the Inkosi Langalibalele Local Municipal council, acting in terms of section 156 read with Part B of Schedule 4 of the Constitution of the Republic of South Africa, and read with section 11 of the Local Government: Municipal Systems Act No. 32 of 2000, hereby makes the following By-law.

TABLE OF CONTENTS

CHAPTER 1 INTERPRETATION

CHAPTER 2 CERTIFICATES

CHAPTER 3 GENERAL REQUIREMENTS FOR PREMISES

CHAPTER 4 ADDITIONAL REQUIREMENTS FOR TOILETS FOR CHILDREN

CHAPTER 5 REQUIREMENTS FOR PREMISES: AFTER-CARE CENTRE

CHAPTER 6 STAFF FACILITIES

CHAPTER 7 SAFETY AND MEDICAL CARE

CHAPTER 8 ADMINISTRATIVE REQUIREMENTS

CHAPTER 9 OFFENCES, PENALTIES AND WITHDRAWAL OF CERTIFICATES

CHAPTER 10 MISCELLANEOUS PROVISIONS

1. CHAPTER 1 INTERPRETATION

Definitions

1. In this By-law, unless the context indicates otherwise –

"Act" means Children's Act No. 38 of 2005, including the regulations and amendments made under that Act;

"A**dequate**" means that which is adequate in the reasonable opinion of the Municipality after having regard to applicable law and guidelines;

"**Approved**" means that which has been approved by the Municipality, after having regard to the reasonable environmental health requirements that may apply in the circumstances;

"**Approved premises**" means any premises that have been approved for the operation of a child care facility and in respect of which a health compliance certificate has been issued;

"Authorised official" means a person authorised to implement the provisions of this by-law, including but not limited to:

- peace officers as contemplated in section 334 of the Criminal Procedure Act No. 51 of 1977;
- municipal or metropolitan police officers as contemplated in the South African Police Service Act No. 68 of 1995; and
- such employees, agents, delegated nominees, representatives and service providers of the municipality as are specifically authorised by the municipality in this regard: Provided that for the purposes of search and seizure, where such person is not a peace officer, such person must be accompanied by a peace officer;

"Certificate of acceptability" means a certificate of acceptability issued by the

Municipality in terms of the Regulations Governing General Hygiene Requirements For Food Premises and the Transport of Food made in terms of the Foodstuffs, Cosmetics and Disinfectants Act No. 54 of 1972 and published by Government Notice R962 of 23 November 2012;

"**Child**" means any person under the age of 18 years and "**children**" has a corresponding meaning;

"Child care facility" means any premises at which six or more children at a time are provided with temporary or partial care apart from their parents, whether for profit or otherwise, and excludes –

- boarding schools;
- school hostels; and
- any establishments which operate mainly for the tuition or training of

children and which are controlled by the State or registered or approved

by the State;

"**Compulsory school-going age**" means the age at which it is compulsory for a child to enter grade 1 in terms of the applicable law;

"**Council**" or "**municipal council**" means the Inkosi Langalibalele Local Municipal council, a municipal council referred to in section 157(1) of the Constitution;

"**Health compliance certificate**" means a health compliance certificate issued by the Municipality in terms of section 6;

"Health compliance certificate holder" means a person to whom a health compliance certificate has been issued in terms of this By-law, and includes–

- a legal person;
- a partnership;
- an association;
- a trust; and
- a person acting on behalf of a health compliance certificate holder;

"**Municipality**" means the Inkosi Langalibalele Local Municipality, a municipality as envisaged in terms of section 155(1) of the Constitution of South Africa and established in terms of Provincial Notice (14) (5).

"Municipal manager" means a person appointed in terms of section 54A of the Municipal Systems Act as the head of administration of the municipal council;

"**National Building Regulations**" means the National Building Regulations and Building Standards Act No. 103 of 1977 and any amendments thereto;

"Person in charge" includes-

- the owner of a child care facility;
- the principal of a child care facility; and
- any person who is apparently in control of a child care facility;

"Play area" means a portion of a premises set apart for children to play;

"**Premises**" means any land or building or part of any land or building in or on which a child care facility is operated; and

"**Suitable**" means that which is suitable in the reasonable opinion of the Municipality.

1.2. Interpretation of By-law

If there is a conflict of interpretation between the English version of this By-law and a translated version, the English version prevails.

1.3. Objects of By-law

The objects of this By-law are to -

- Regulate the operation of child care facilities by requiring operators to apply for a health compliance certificate;
- Ensure that the premises on which child care facilities are operated are age- appropriate and suitable for the health and well-being of children;
- impose minimum safety standards; and
- Make provision for the medical care of children while attending child care facilities.

1.4. Application of By-law

1.4.1. This By-law applies to all areas which fall under the jurisdiction of the Inkosi Langalibalele Local Municipality.

1.5. Existing child care facilities

- 1.5.1.An authorised official may grant an extension of time to a person who was operating a child care facility before the date of commencement of this By-law so that such person may comply with the provisions of this By-law within 9 months of the date of commencement.
- 1.5.2.The Municipality may, in any case where reasons to its satisfaction are given, extend the period stated in subsection (1) by not more than a further 12 months.

2. CHAPTER 2 CERTIFICATES

2.1 Health compliance certificates

- 2.1.1. No person may operate a child care facility on any premises unless he or she has been issued with a health compliance certificate by the Municipality confirming that the premises, and the facilities and services available on those premises, comply with this By-Law.
- 2.1.2. Every health compliance certificate must contain the following minimum information:
 - the maximum number of children which may be cared for on the approved premises;
 - The maximum number of children of different age groups which may be cared for on the approved premises;
 - The minimum and the maximum ages of the children permitted to be cared for on the approved premises; and
 - The hours during which the child care facility may operate.
- 2.1.3. A health compliance certificate must be displayed on every approved premises in such a way that it is clearly visible at all times to any person entering the premises.

- 2.1.4. The authorised official may issue a health compliance certificate if he or she is satisfied that the:
 - Premises on which it is proposed to operate the child care facility; and
 - Facilities and services available on those premises, comply with this By-law.
- 2.1.5. A health compliance certificate is issued in respect of specific approved premises. This means that a health compliance certificate;
 - Becomes invalid if a health compliance certificate holder dies or ceases to operate a child care facility from the approved premises;
 - Is not transferable to any other person;
 - Is not transferable to, or valid for, any other child care facility or premises which the health compliance certificate holder may own, have an interest in or subsequently own or acquire an interest in;
 - Is not transferred when the holder of the health compliance certificate disposes of the child care facility concerned or of the approved premises; and
 - May not be bequeathed by the health compliance certificate holder to any heir or legatee.
 - If a health compliance certificate holder wishes to move his or her child care facility to premises other than the approved premises, he or she must apply for and obtain a new health compliance certificate in respect of those new premises.
- 2.1.6. If a health compliance certificate holder wishes to make alterations to premises to which a health compliance certificate relates, he or she must:
 - bring his or her intention to the attention of the Municipality before commencing the alterations; and
 - apply for and obtain a new health compliance certificate before beginning to operate a child care facility from those altered premises.

3. CHAPTER 3 GENERAL REQUIREMENTS FOR PREMISES

3.1. Compliance with National Building Regulations

- 3.1.1. Every structure on premises on which any child care facility is operated or is to be operated must comply with the requirements of the National Building Regulations.
- 3.1.2. The authorised officer shall be entitled to approve an informal structure on any premises on which a child care facility is operated or is to be operated, provided that the structure:
 - Is stable;
 - Is waterproof
 - Is sufficiently ventilated;
 - Is constructed of materials which are safe;
 - Is supplied with a portable fire extinguisher or other appropriate firefighting equipment;

- Does not contain any physical features which present or might present a risk to children; and
- Complies with any other additional requirements determined by the Municipality from time to time.
- 3.1.3. The Municipality may at any time amend the list in subsection (2) to keep in accordance with the safety and well-being of children.

3.2. Indoor play areas

- 3.2.1. A separate indoor play area must be provided on every premises on which a child care facility is operated.
- 3.2.3. The indoor play area must:
 - Be used for play only;
 - Provide not less than 1,5 m² of free floor area per child;
 - Separate children under the age of three years from children over the age of three years (movable partitions may be used to create this separation);
 - Have exterior walls and a roof which is impermeable to wind and rain;
 - Have windows which open to provide sufficient natural light and crossventilation;
 - Have a floor which has a smooth, impermeable surface that is easy to wash; and
 - Have sufficient safe indoor play equipment.

3.3. Outdoor play areas

- 3.3.1. An outdoor play area must be provided on every premises on which a child care facility is operated.
- 3.3.2. The outdoor play area must:
 - comprise of not less than 2 m² of outdoor area per child;
 - be, in the opinion of the Municipality, a safe area for children of the age concerned to play;
 - not have any excavations, steps, projections, levels or surfaces that may, in the opinion of the Municipality, be dangerous or may constitute a hazard; and (d) have sufficient safe outdoor play equipment.
- 3.3.3. If no outdoor play area is available at a premises, the health compliance certificate holder may, subject to the approval of the Municipality, substitute an additional indoor play area of 1.5 m² per child for the outdoor play area.

3.4. Toilets

3.4.1. Adequate toilets must be provided for the children on every premises on which a child care facility is operated.

- 3.4.2. Where a sewer reticulation system or other sewage disposal system approved by the Municipality, and a supply of water, are available on the premises, at least two approved toilets must be provided for every 20 children.
- 3.4.3. Where neither a sewer reticulation system nor other sewage disposal system approved by the Municipality, and no supply of running water, are available on the premises, then the following must be provided:
 - An approved toilet on the premises or immediately adjacent to the premises; or (b) at least two containers for every eight children.
- 3.4.4. Where containers are provided as contemplated in subsection (3)(b) -
 - The contents of the containers must be disposed of regularly during the day into an approved toilet;
 - The containers must be kept in a clean and sanitary condition at all times;
 - The container must be of a size suitable for use as a toilet and must be placed under a properly constructed seat; and
 - The container must have a tight-fitting lid which is applied when the containers are removed for emptying.
- 3.4.5. Toilets must have an adequate-
 - Supply of toilet paper, soap and paper towels available and accessible to the children; and
 - Number of bins with self-closing lids for the disposal of paper, paper towels, tissues and other waste materials.

3.6. Washing facilities

- 3.6.1. Adequate washing facilities must be provided for the children on every premises on which a child care facility is operated.
- 3.6.2. Where a sewer reticulation system or other sewage disposal system approved by the Municipality, and a supply of running water, are available on the premises, hand washbasins must be provided as follows
 - hand washbasin must be provided for every 20 children;
 - hand washbasins must be placed at a height convenient for children; and
 - hand washbasins must be supplied with running water.
- 3.6.3. Where neither a sewer reticulation system or other sewage disposal system approved by the Municipality, nor a supply of running water, are available on the premises:
 - The washing facilities must be supplied with a minimum of 25 litres

of potable water a day in a potable water container which-

 \circ can be closed; and

- must be accessible for supply to the hand washbasins
 - Provided that water is dispensed from the container for use in the hand washbasin and that no children wash in the container;
- one suitable container must be supplied for every 20 children; and
- a container or containers must be placed at a height convenient for children.
- 3.6.4. Washing facilities must have an adequate:
 - supply of soap and paper towels available and accessible to the children; and
 - number of bins with self-closing lids for the disposal of paper, paper towels, tissues and other waste materials.
- 3.6.5. If water supply to the child care facility is interrupted for any reason, the person in charge of the child care facility must–
 - implement an alternate water supply arrangement within 24 hours of interruption of water supply; or
 - close the child care facility until water supply is restored.

3.7. Kitchens

- **3.7.1** Every child care facility which provides meals to children from a kitchen on the premises must have a separate approved area set aside, with due regard for the safety of children, as a kitchen for the preparation of food and the washing up and rinsing of crockery, cutlery, pots, pans and other kitchen utensils.
- 3.7.2. The kitchen must
 - Have a double bowl sink;
 - Have a separate hand wash basin;
 - Be arranged so that the utensils and other kitchen equipment are inaccessible to children; and
 - Meet the requirements of the Regulations Governing General Hygiene Requirements For Food Premises and the Transport of Food made in terms of the Foodstuffs, Cosmetics and Disinfectants Act No. 54 of 1972 and published by Government Notice R962 of 23 November 2012.
- 3.7.3. No person may provide meals to children in a child care facility from a kitchen on the premises unless he or she has been issued with a certificate of acceptability by the Municipality in respect of that kitchen.
- 3.7.4. If any child at a child care facility is bottle-fed,
 - The bottles must be clearly marked with the name of the child;
 - The bottles must be supplied with suitable lids or caps;
 - Any filled bottles brought from home must be suitably stored in the kitchen in a cooler box or refrigerator in such manner as to prevent contamination and spoilage; and
 - The child's bottles must be suitably rinsed in the kitchen.

- 3.7.5. The children must not have access to a kitchen contemplated in subsections (1), (2) or (3), or to any storage space or storage facility contemplated in subsection (4).
- 3.7.6. Where there is no formal kitchen as stated in section 12(2), an area must be demarcated and set aside for the above activities to take place.

3.8. Storage

- 3.8.1. Any premises on which a child care facility is operated must have adequate and suitable storage space and storage facilities for:
 - Food, crockery, cutlery and kitchen utensils, if a kitchen is provided;
 - The personal belongings of each child; and
 - The personal belongings of the staff of the child care facility.
- 3.8.2. The storage facilities must be lockable and reasonable steps must be taken to ensure that children do not have access to any storage space or storage facility contemplated in subsection (1).

3.9. Seating and resting

- 3.9.1. Any premises on which a child care facility is operated must:
 - If seating is provided, have suitable and safe seating; and
 - If tables are provided, have suitable and safe tables which are the correct size to ensure that each child sits comfortably.
- 3.9.2. If full day care is provided at a child care facility, then every child at the facility must have an approved resting or sleeping mat or mattress which is-
 - Marked with the name or symbol of the child to whom the mat or mattress is allocated;
 - Made of suitable waterproof material; and
 - Covered with a removable washable cover which is also marked with the name or symbol of the child to whom the mat or mattress is allocated.
- 3.9.3. If blankets are provided at the child care facility, then they must be marked with the name or symbol of the child to whom the blanket is allocated.
- 3.9.4. Reasonable steps must be taken to ensure that a child does not share a sleeping mat or mattress, or any blanket, with another child.

3.10. Fencing

- 3.10.1.1. Any premises on which a child care facility is operated must be enclosed with approved fencing so as to prevent:
 - A child from leaving the premises on his or her own accord;
 - The entrance of domestic animals onto the premises; and (c) unauthorised access or entry.

- 3.10.1 Fencing around a child care facility must meet the following requirements:
 - The fencing must be not less than 2m high;
 - There must be no gaps in the fencing wider than 100mm;
 - Vertical members must be placed not more than 1000mm apart;
 - Horizontal members must be placed at intervals which make it difficult for a child to climb; and
 - The fence must be constructed of material which cannot reasonably cause harm to children.
- 3.10.2 A fence referred to in subsection (2) must have a gate which is self-closing and self-locking. A gate will only be regarded as self-locking for the purposes of subsection (2) if it cannot be readily opened by an unauthorised person. In this regard, a gate which closes by means of a latch only, with no other means of securing the gate, will not be regarded as self-locking.
- 3.10.3 If a pool is permitted on any premises on which a child care facility is operated, the pool must be-
 - Built in accordance with an approved plan, supported by an acceptable certificate
 from an angineer or other component perception

from an engineer or other competent person;

- Provided with an approved net;
- Fenced in the manner contemplated in subsection (2); and
- Provided with a suitable twin gate system with gates that are self-closing and self-locking (which may close by means of a latch).
- 3.10.4 Portable pools are not permitted on any premises on which a child care facility is operated.

4. CHAPTER 4 ADDITIONAL REQUIREMENTS FOR TOILETS:

4.1. **Toilets: older than three years**

- 4.1.1 Toilets for children over the age of three years must be in an approved, screenedoff and roofed area of the premises, separate to toilet facilities for children who are younger than three years.
- 4.1.2 Separate toilets must be provided for boys and girls of school-going age.

4.2 Toilets: under three years

- 4.2.1 Toilets for children who are under three years of age, or who are still in nappies, must include an approved separate nappy-changing area.
- 4.2.2 The nappy-changing area must have:
 - A nappy-changing unit with an impermeable surface that can be easily cleaned
 - At least 1 hand washbasin;
 - Access to water: Provided that if no running water is available on the premises, an approved source of clean potable water must be available and accessible to the nappy-changing area on a daily basis;
 - Disposable material for the cleaning of children who are in nappies;
 - Approved facilities for the cleaning of cloth nappies if children in cloth nappies attend the child care facility;

- Approved separate containers for the storage of clean nappies and soiled nappies and other waste, as well as an approved area for the storage of containers containing soiled nappies and other waste; and
- Approved facilities for the cleaning of cloth nappies.

5. CHAPTER 5 ADDITIONAL REQUIREMENTS FOR PREMISES: AFTER CARE CENTRE

5.1. Separate facilities for after-care centre

5.1.1 If a child care facility cares for children of compulsory school-going age and children under compulsory school-going age on the same premises, facilities available for the children of compulsory school-going age must be separate from the facilities available for the children under compulsory school-going age.

5.2. Indoor study area

- 5.2.1 An indoor study area consisting of 1.5 m² of free floor area per child must be provided on any premises on which a child care facility operates an afterschool centre for children of compulsory school-going age.
- 5.2.2 The indoor study area must have:
 - Exterior walls and a roof which is impermeable to wind and rain;
 - Windows which open to provide sufficient natural light and crossventilation; and
 - A floor which has a smooth, impermeable surface that is easy to wash.

6. CHAPTER 6 STAFF FACILITIES

6.1. Staff toilet and hand-washing facilities

- 6.1.1 Any premises on which a child care facility is operated must have toilet and hand- washing facilities for the staff of the child care facility.
- 6.1.2. The staff toilet and hand-washing facilities must be:
 - Easily accessible to the staff;
 - Separate from the toilet and wash facilities used by the children; and
 - Provided with soap and towels at all times.

6.2. Bathroom facilities of staff resident on the premises

6.2.1 If any staff member of a child care facility resides on the premises on which the child care facility is operated, the toilet and bathroom facilities for the staff must be easily accessible from their living quarters.

No. 1926 27

7. CHAPTER 7 SAFETY AND MEDICAL CARE

7.1 Sickbay

- 7.1 Every premises on which a child care facility is operated must have an area set aside as a sickbay for the treatment and care of any child who becomes ill or who is injured until such time as the child is collected by his or her parents or guardian.
- 7.2 The sickbay may only be used for the treatment of ill or injured children and may not, in the ordinary course of events, be used for the treatment or care of children who have become ill or injured outside the hours of operation of the child care facility.
- 7.3 The sickbay must be equipped with -
 - An approved, fully lockable and fully equipped first-aid unit, which must be kept out of the children's reach; and (b) a bed or a mattress.
- 7.4 In addition, every sickbay must have an approved method for washing hands and every premises on which a child care facility is operated must have a working telephone available to notify parents or guardians of illness or injury and, where applicable, to summon medical assistance.

8. Medical care for children

- 8.1 The person in charge of a child care facility must
 - If a child becomes ill, or suffers an injury, requiring medical attention: notify the child's parent or guardian immediately; and
 - Summon medical assistance or take the child to his or her medical practitioner;
 - If a child becomes ill, or suffers an injury, but does not require medical assistance, provide the necessary care and treatment in the sickbay;
 - If a child has a notifiable disease, notify the relevant authority immediately;
 - If a child is under compulsory school-going age, ensure that he or she has completed the basic immunisation schedules as determined by the National Immunisation Programme;
 - Comply with the provisions of the regulations relating to the exclusion of children from school on account of an infectious disease, made under the Health Act No. 63 of 1977; and
 - Report cases of head lice to parents and ensure that children are not allowed back on the premises until the head lice have been eradicated.
 - 8.2. The person in charge of a child care facility may only allow medication to be administered to a child in terms of written consent from the child's parents, which:
 - identifies the medication;
 - specifies the dosage and frequency at which the medication must be administered; and
 - the period for which the medication must be administered.

8.3. Safety

- 8.3.1. The person in charge of a child care facility must ensure that-
 - The children are adequately protected against fires, hot water installations, electrical fittings and appliances, heating appliances and any other object or thing which may be dangerous or cause injury to any child;
 - Adequate fire extinguishers are provided and that the premises otherwise comply with the National Building Regulations and Building Standards Act No. 103 of 1977; (c) if the children are under compulsory school-going age, any slats or rails forming part of a fence, security gate, playpen, bed, cot, balustrade or any other object or structure whatsoever are:
 - not more than 75 mm apart;
 - suitably installed and maintained in a good state of repair;
 - o painted only with non-toxic paint; and
 - not less than 1m high, with the exception of fences which must, in terms of section 16(2), be not less than 2m high;
 - all medicines, pesticides, detergents and other substances that may be harmful to children are locked in a storage facility and are stored so as not to be accessible to any child;
 - no noxious or poisonous plants or shrubs grow on the premises;
 - no animal is kept on the premises without the approval of the authorised official;
 - no person known or suspected to be suffering from an infectious or contagious disease or who has been in contact with such a person is allowed on the premises while that person is, in the opinion of the authorised official, capable of transmitting the infectious or contagious disease;
 - if the children are under compulsory school-going age, no swimming pool, sand pit or other structure is permitted on the premises without the approval of the authorised official; and

- any reasonable measures that may, in the opinion of the authorised official, be necessary to protect the children from any physical danger are taken.
- 8.3.2 An authorised person may undertake safety audits as and when necessary and must compile a report based on the findings of each visit on a prescribed form (Annexure A).
- 8.3.3 Should the report contemplated in (2) reflect that the child care facility does not adhere to any provisions of this by-law, section 39 of this By-law may become applicable.

8.4 Maintenance

8.4.1 Any person in charge of a child care facility must ensure that every part of the premises on which the child care facility is operated, including any outdoor area and all structures and equipment, is maintained in good repair and in a clean and tidy condition.

8.5 Refuse

- 8.5.1 Any person in charge of a child care facility must provide:
 - An adequate number of bins with liners, inside the premises, for the disposal of paper, paper towels, tissues and other waste materials
 - An approved refuse area, which is roofed and is graded to a gully; and
 - Adequate refuse bins within the refuse area for the storage of refuse pending removal by the Municipality.

8.6. Staff

- 8.6.1 Any person in charge of a child care facility must ensure that:
 - Every employee working on the premises is physically clean and in a state of good health;
 - No person on the premises uses tobacco, any tobacco product, alcohol or any drug or other harmful substance in the presence of any child; and
 - No person on the premises is under the influence of alcohol, drugs or any other harmful substance.
- 8.6.2 All employees must be subjected to criminal clearance checks before employment can be secured with the child care facility.

8.7 Meals

8.7.1 Any person in charge of a child care facility must ensure that, if meals are provided for children, the meals meet the requirements of the relevant authority.

8.8. Transport

- 8.8.1 Any person in charge of a child care facility must, if transport is provided to children to or from the premises or elsewhere, ensure that:
 - The doors of the vehicle have child locks, such that they cannot be opened from inside the vehicle by a child;
 - No child is transported in the front seat of a vehicle or placed under the seat of a vehicle;
 - No baby in a carry cot is placed under a seat of a vehicle;
 - The vehicle in which any child is transported is not overloaded in terms of any applicable legislation;
 - The driver of the vehicle in which any child is transported is licensed to transport passengers in accordance with the applicable legislation;
 - The vehicle in which any child is transported is licensed to transport passengers, has car seats and seat belts and is roadworthy in accordance with the applicable legislation; and
 - The vehicle is fitted with seat belts and car seats which, given the age of the children transported, comply with the applicable legislation.
- 8.8.2 If children under compulsory school-going age are transported, then the person who operates the child care facility must ensure that while being transported, the children are supervised by at least one adult apart from the driver of the vehicle.
- 8.8.3 Any person in charge of a child care facility must ensure compliance with the provisions of subsections (1) and (2) regardless of whether transport is provided by that person, the child care facility, or by a third party on behalf of that person or the child care facility.

9. CHAPTER 8 ADMINISTRATIVE REQUIREMENTS

9.1 Applications for admission

- 9.1.1 The person in charge of a child care facility must ensure that every child's parent or guardian makes written application for the child to attend the facility.
- 9.1.2 Every application for a child to attend a child care facility must include the following minimum information:
 - the child's full name;
 - the child's date of birth;
 - the child's age;
 - the child's identity number, where applicable;
 - the child's sex;
 - the name of each parent or guardian;
 - the residential address and telephone numbers (landline and, if applicable, cell phone) of each parent or guardian;

- the place of work and work telephone numbers of each parent or guardian;
- the name, address and telephone numbers of a responsible person (other than a parent or guardian) who may be consulted in emergencies; and
- the name, address and telephone number of the child's medical practitioner.
- 9.1.3 Every application for a child to attend a child care facility must include the parent's or guardian's consent to the owner consulting the child's medical practitioner when the child is in need of medical attention.
- 9.1.4 The person in charge of a child care facility must ensure that the date on which the child is admitted to the facility and the date on which the child ceases to be cared for at the facility are recorded on the application form.

9.2 Medical reports

- 9.2.1 The person in charge of a child care facility must, at the same time that the application form is completed, obtain from the parent or guardian of each child admitted to the child care facility a report which contains the following minimum information:
 - The child's general state of health and physical condition;
 - The nature and dates of any operations that the child has undergone;
 - The nature and dates of any illnesses or communicable diseases that the child has suffered from;
 - The details of allergies that the child suffers from;
 - Information about any medical treatment that the child is undergoing or has undergone; and
 - If the child is under compulsory school-going age, the details of any immunisation that the child has received.

9.3 Registers

- 9.3.1 The person in charge of a child care facility must keep:
 - general register in which is recorded the details listed in sections 30(2) and 31 regarding every child presently admitted at the facility; and
 - an attendance register in which is recorded the presence or absence of each child on a daily basis and, in the case of absence, the reasons for the absence.

9.4 Incident book

9.4.1 The person in charge of a child care facility must keep a journal, diary or other similar book in which important or significant events relating to the child care facility and the children, including illnesses and accidents, and the details of medications administered, are recorded.

9.5 Communication book

9.5.1 The person in charge of a child care facility must ensure that each child is issued with a communication book which is sent home with the child each

day and which provides the basis for communication between the child care facility and parents.

9.6 Retention of records

- 9.6.1 The person in charge of a child care facility must keep records for the following time periods:
 - application forms and medical forms: a minimum of 2 years after the date on which the child ceases to be cared for at the facility; an
 - general registers, attendance registers and journals: a minimum of 2 years after the date of the last entry in each of those documents.
- 9.6.2 The records must be retained in a safe place allowing ready access by the person who operates the child care facility. Reasonable steps must be taken to prevent damage to or destruction of the records.

9.7 Suspension or termination of operation

9.7.1 A health compliance certificate holder must notify the Municipality in advance and in writing if he or she intends suspending or terminating the operation of the child care facility to which his or her health compliance certificate relates.

10. CHAPTER 9 OFFENCES, PENALTIES AND WITHDRAWAL OF CERTIFICATES

10.1 Offences

10.1.1 A person is guilty of an offence under these By-laws if he or she:

- unlawfully prevents an authorised official entry to his or her premises or causes or permits any other person to prevent entry;
- obstructs or hinders an authorised official in the performance of his or her duties or causes or permits any other person to so obstruct or hinder the authorised official;
- refuses or fails to provide to an authorised official such information as is required to allow an authorised official to perform a function in terms of this By-law;
- knowingly gives false or misleading information to an authorised official
- impersonates an authorised official;
- contravenes or fails to comply with any provision of this By-law;
- contravenes any provision or condition in respect of his or her health compliance certificate; or
- contravenes or fails to comply with any order or notice lawfully issued under this by-law

10.2 Penalties

- 10.2.1 Any person who is convicted of an offence under this By-law is liable to a fine not exceeding an amount of R2000-00 or to imprisonment for a period not exceeding 2 years, or to both such fine and imprisonment.
- 10.2.2 In the case of a continuing offence, an additional fine of an amount not exceeding R 200 per day or imprisonment for a period not exceeding 10 days, for each day on which such offence continues or both such a fine and imprisonment, will be imposed.

10.3. Withdrawal of health compliance certificates

10.3.1 The Municipality may, in its discretion, withdraw a health compliance certificate and a certificate of acceptability (if applicable) if the health compliance certificate holder is convicted of a breach of any of the provisions of this By-law.

10.3 Right of entry and inspection of premises and records

- 10.4.1 A duly authorised official of the Municipality may, for any purpose connected with the enforcement of this By-law at all reasonable times and without prior notice enter any premises:
 - on which a child care facility is being operated; or
 - if he or she has reasonable grounds to suspect that a child care facility is being operated on the premises, in order to carry out such examination, inquiry or inspection on the premises as he or she may deem necessary.

11. CHAPTER 10 MISCELLANEOUS PROVISIONS

11.1 Delegations

- 11.1.1. Subject to the Constitution and applicable national and provincial laws, any:
 - power, excluding a power referred to in section 160(2) of the Constitution; (b) function; or
 - duty, conferred, in terms of this By-law, upon the Council, or on any of the Municipality's other political structures, political office bearers, councillors or staff members, may be delegated or subdelegated by such political structure, political office bearer, councillor, or staff member, to an entity within, or a staff member employed by, the Municipality.
- 11.1.2 The delegation in terms of subsection (1) must be effected in accordance with the system of delegation adopted by the Council in accordance with section 59(1) of the Local Government: Municipal Systems Act No. 32 of 2000, subject to the criteria set out in section 59(2) of said Act.
- 11.1.3 Any delegation contemplated in this section must be recorded in the Register of Delegations, which must contain information on the –
 - entity or person issuing the delegation or sub-delegation;
 - recipient of the delegation or sub-delegation; and
 - conditions attached to the delegation or sub-delegation.

12. Appeals

- 12.1 A person whose rights are affected by a decision taken by the Municipality in terms of this By-law may appeal against that decision in terms of the Appeals provision contained in the Local Government: Municipal Systems Act No. 32 of 2000 by giving written notice of the appeal and reasons to the municipal manager within 21 days of the date of the notification of the decision.
- 12.2. The municipal manager must promptly submit the appeal to the appropriate appeal authority.
- 12.2. The appeal authority must commence with an appeal within six weeks and decide the appeal within a reasonable period.
- 12.3. The appeal authority must confirm, vary or revoke the decision, but no such variation or revocation of a decision may detract from any rights which may have accrued as a result of the decision.
- 12.4. The appeal authority must furnish written reasons for its decision on all appeal matters.
 - All appeals lodged are done so in terms of the Local Government: Municipal Systems Act No. 32 of 2000 and not in terms of this By-law.
 - Where a conviction has been affirmed by a court of law and the accused wishes to appeal such conviction, the appeal must take place in terms of the court's appeal process and not in terms of subsections (1) to (5).

13. Short title and commencement

This By-law is called the Child Care Facilities By-law, 2017 and takes effect on the date on which it is published in the *Provincial Gazette* or as otherwise indicated in the notice thereto.

ANNEXURE A

HEALTH INSPECTION REPORT FOR DAY CARE CENTRES

Our Reference: _____

Reference no:

Tel:
Tel:
Tel:
Tel

NUMBER OF STAFF

Teacher	Cleaner	Food	
		Handlers	

NUMBER OF CHILDREN

Boys Girls	Grand total
------------	-------------

Age Group of Children	
Premises suitable to accommodate	

<u>1. Building structure</u>

1.1	Nature	of	Structure:
	1.2 State repair:		- of
I	Paint:		Interior:

1.7

Exterior:

1.3 Drainage:
1.4 Lighting:
1.5 Ventilation:
1.6 Floor:
Roof:

2. Indoor Play Area

According to guidelines for early childhood development services:

 There should be 1, 5 m² of indoor play space per child and 2m² of outdoor play space per child.

2.1 furniture:	Туре	of
2.2		Condition:
2.3 Electricity		
2.4 Safety:		

3. Food Preparation Area

Kitchen	Milk kitchen	

Source of water	Hot water pro	ovision
-----------------	---------------	---------

Water storage	Hand	washing	
	facilities		

Types of meals

Refrigerator provided		Cooking Facilities	
-----------------------	--	--------------------	--

Storage Area provided	Cooking/eating utensils	
Type of meals provided	Snack provided	
Food prepared within premises	Food supplier	

<u>4.</u> Sanitation facilities

	Pit/ VIP	Water closets	Wash basin	hand	Urinal
Children					
Staff					

COMMENT ON HYGIENE

5. Outdoor Area

5.1 Nature of Outdoor Area

Grass	Shaded	Paved	

5.2 Provision of outdoor area

Swings	Slide	Jungle	Toys	
		gym		
Sandpit	Swimming pool	Fenced	Height	

6. General

6.1	Vaccination	status Yes	No	
availa	ble			

6.2 Hygiene Standard of premises

Very	Good	Satisfactory	Poor	
good				

6.3 First aid kit provided	Yes	No
6.4 Evidence of vermin infestation	Yes	No
6.5 Waste bins provided	Yes	No

7. Refuse disposal and removal

 Recommend the crèche 	be Yes	No	registered
--	--------	----	------------

Number of children to be registered	
(According to the measured size of indoor	
space)	

9. COMMENTS

Date:	Name:

Authorised Official's Signature_____

INKOSI LANGALIBALELE LOCAL MUNICIPALITY



Inkosi Langalibalele Local MUNICIPALITY-UMKHANDLU WENDAWO

Policy Name	LIQUOR TRADING DAYS AND HOURS BY-LAW
Policy Number	
Status (1 st Draft)	DRAFT
Date	10 AUGUST 2017
Council Resolution	
Date Approved	
Date Last Amended	NEWLY ESTABLISHED BY-LAW
Date for Next Review	
Date Published on Internet	

INKOSI LANGALIBALELE LOCAL MUNICIPALITY: LIQUOR TRADING DAYS AND HOURS BY-LAW, 2017

To provide for the regulation of trading days and hours of liquor establishments and for matters incidental thereto.

PREAMBLE

WHEREAS there is a need for the Inkosi Langalibalele Local Municipality to control and regulate the operating days and hours for liquor establishments within its jurisdiction;

AND WHEREAS the Inkosi Langalibalele Local Municipality is authorised according to Section 78 of the Kwazulu-Natal Liquor Licensing Act No. 6 of 2010, to make by-laws for the control and regulation of trading hours and days for liquor establishments within its area of jurisdiction;

NOW THEREFORE the Municipal Council of the Inkosi Langalibalele Local Municipality, acting in terms of section 78 (1)(b) of the KwaZulu-Natal Liquor Licensing Act No. 6 of 2010, and read with section 11 of the Local Government: Municipal Systems Act No. 32 of 2000, hereby makes the following By-law:

TABLE OF CONTENTS

- 1. Definitions
- 2. Object of the By-law
- 3. Application of the By-law
- 4. Trading days and hours
- 5. Extension of trading hours
- 6. Powers of officials
- 7. Offences
- 8. Penalties
- 9. Appeals
- 10. Delegations
- 11. Short Title and Commencement
 - 12. Schedule

Definitions

1. In this By-law, unless the context indicates otherwise:

"Authorised official" means a person authorised to implement the provisions of the bylaws, including but not limited to:

- peace officers as contemplated in section 334 of the Criminal Procedure Act No. 51 of 1977;
- Municipal Traffic Officers as contemplated in the SAPS Services Act of 1995; and
- such employees, agents, delegated nominees, representatives and service providers of the Municipality as are specifically authorised by the Municipality in this regard;

"drinking in public" includes

 "establishment" includes any premises, business, outlet or land use activity from which liquor is sold;

"liquor" means:

- A liquor product as defined in section 1 of the Liquor Product Act No. 60 of 1989;
- o Beer or traditional African beer, or
- Any other substance or drink declared to be liquor under the Liquor Act No.
 59 of 2003, but does not include mentholated spirits;

"Liquor establishment" means any place where liquor is sold for on-site or off-site consumption;

"**Off-site consumption**" means where liquor is consumed on a premises other than where it was purchased;

"**On-site consumption**" means where liquor is consumed on the premises on which it was purchased;

"Municipality" means the Inkosi Langalibalele Local Municipality, a municipality as envisaged in terms of Section 115(1) of the Constitution of South Africa;

"**special event**" means an event organised at a specific place for a specified duration;

trader" means any individual or business who has a business license and a liquor license and is authorised to sell liquor to the public in any quantity for consumption or retail; and

"tavern" means any residentially zoned premises where liquor is sold for consumption on the premises and where food may be provided incidentally.

2. Objects of the By-law

• The objects of this By-law are to regulate and control the trading days and hours for the on-site consumption of liquor the off-site consumption of liquor and the different categories of liquor establishments, and impose penalties for the contravention of this By-law.

3. Application of the By-law

• This By-law applies throughout the Municipality's area of jurisdiction in respect of liquor establishments.

4. Trading days and hours

- The council of Inkosi Langalibalele Local Municipality hereby resolves that the trading days and hours for each category of liquor establishments are as set out in Schedule A of this by-law.
- The Municipality may by resolution alter the trading days and hours contained in Schedule of this by-law.
- A departure from the days and times listed in Schedule A shall only occur upon an application being made to the Municipality in terms of section 5 of this bylaw.

5. Extension of trading hours

- Where a trader desires to depart from the trading days and hours set out in Schedule A of this by-law, an application to the Municipality may be made, after paying a non- refundable prescribed fee, for an extension of the trading hours.
- The Municipality, when considering such application, shall take into account:
 - The area in which the premises is based;
 - The impact on the environment in that area;
 - The impact on the community in that area;
 - The impact on businesses in that area;
 - Any nuisance that may be caused; and
 - Any other relevant factor.
 - The Municipality must consider the application and subject to its discretion decide to grant or decline such application based on subsection (2) above.
 - The Municipality reserves the right to determine the duration of the extended trading days and hours and to impose any other condition.
 - Where an application is refused, the Municipality shall provide the applicant with written reasons for the refusal.

6. Powers of officials

- An authorised official may request a liquor trader to produce their liquor license upon demand.
- Where an authorised official suspects that an establishment is selling liquor outside of the designated time frame as set out in Schedule A, they may enter such premises to conduct an inspection.

7. Offences

- An offence is committed where a trader or an employee of a trader:
 - Interferes with or hinders the inspection and the investigation of an official;
 - Fails to comply with an instruction of an official;
 - Fails to produce a liquor license;
 - Is not in possession of an extended days and hours trading permit and trades outside of the trading days and hours prescribed within Schedule A; or
 - Contravene any other section of this by-law.
- It is an offence for a person to drink in public within the jurisdiction of the municipality.

8. Penalties

- A warning shall be issued against a trader or an employee of a trader who contravenes this by-law.
- The warning shall include the following:
 - The name of the trader or employee of the trader;
 - The offence;
 - The steps to be taken by the trader or the employee of a trader to rectify the offence;
 - The period within which the offence may be rectified by the trader or the employee of a trader; and
 - Consequences where the offence remain unrectified after the expiry of the period contemplated in 8(2) (d).
- Where a trader or an employee of a trader is found guilty of an offence in terms of this by-law, s/he shall be liable on conviction to:
 - A minimum fine of R2 000-00 and a maximum of R3 000 000-00; (b) imprisonment for a minimum period of 2 years; or (c) both a fine and imprisonment.
 - Upon conviction all liquor products will be confiscated and destroyed
 - All fines and sentences imposed are subject to the discretion of the chief magistrate.

9. Appeals

- A person whose rights are affected by a decision taken by the Head of Health or any authorised official in terms of this By-law may appeal against that decision in terms of the Appeals provision contained in the Local Government: Municipal Systems Act No. 32 of 2000 by giving written notice of the appeal and reasons thereof to the Municipal Manager within 21 days of the date of the notification of the decision.
- The Municipal Manager must promptly submit the appeal to the appropriate appeal authority.
- The appeal authority must commence with an appeal within 6 weeks and decide the appeal within a reasonable period.

- The appeal authority must confirm, vary or revoke the decision, but no such variation or revocation of a decision may detract from any rights which may have accrued as a result of the decision.
- The appeal authority must furnish written reasons for its decision on all appeal matters.
- All appeals lodged are done so in terms of the Local Government: Municipal Systems Act No. 32 of 2000 and not in terms of this By-law.
- Where a conviction has been affirmed by a court of law and the accused wishes to appeal such conviction, the appeal must take place in terms of the court's appeal process and not in terms of subsections (1) to (5).

10. **Delegations**

- Subject to the Constitution and applicable national and provincial laws, any:
 - power, excluding a power referred to in section 160(2) of the Constitution
 - o function or
 - duty conferred, in terms of this By-law, upon the Council, or on any of the Municipality's other political structures, political office bearers, councillors or staff members, may be delegated or sub-delegated by such political structure, political office bearer, councillor, or staff member, to an entity within, or a staff member employed by, the Municipality.
- The delegation in terms of subsection (1) must be effected in accordance with the system of delegation adopted by the Council in accordance with section 59(1) of the Local Government: Municipal Systems Act No. 32 of 2000, subject to the criteria set out in section 59(2) of said Act.
- Any delegation contemplated in this section must be recorded in the Register of Delegations, which must contain information on the:
 - entity or person issuing the delegation or sub-delegation;
 - o recipient of the delegation or sub-delegation;
 - o conditions attached to the delegation or sub-delegation; and

11. Short title and commencement

This by-law is called the Inkosi Langalibalele Municipality: Liquor Trading Days and Hours By-law, 2017 and takes effect on the date of publication in the *Provincial Gazette*.

SCHEDULE A

CATEGORY A ONSITE CONSUMPTION	TRADING DAYS	TRADING HOURS
Accommodation Establishments which operate 24 hours a day & whose service offering includes minibar facilities in guest		24 hours
bedroomsorroom serviceOtherAccommodationEstablishments whichdonotofferin guestbedroomsorroomservice	Daily	10h0002h00
Restaurants	Daily	10h0002h00
Clubs Night Clubs	Daily Daily	10h0002h00 10h0004h00
Casinos Sports Facilities	Daily Daily or whenever in use	24 hours 10h00 23h00
Pub	Daily	10h0002h00
Tavern	Daily	10h0024h00
Theatres	Daily	10h0024h00
Restaurants	Daily	10h0002h00
CATEGORY B OFFSITE CONSUMPTION	TRADING DAYS	TRADING HOURS
Liquor Store	Monday - Friday	08h00v - 20h00
	Saturday	08h00 - 17h00
	Sunday	10h00 - 15h30
Grocers Wine and Liquor Store	Monday - Friday	08h00 - 20h00
	Saturday	08h00 - 17h00
	Sunday	10h00 - 15h30
CATEGORY C SPECIAL EVENTS	TRADING DAYS	TRADING HOURS
Event days	Any Day	Trading days and hours are subject

		to	the	permit
		issued		
		by	the	council
CATEGORY D	TRADING	TRADIM	١G	HOURS
	DAYS			
Micro Manufacturers	Daily	07h00 - 22h00		

INKOSI LANGALIBALELE LOCAL MUNICIPALITY			
Incal Municipality- UMMANDLU WENDAWO			
Policy Name	NUISANCE BY-LAW		
Policy Number			
Status (1 st Draft)	DRAFT		
Date	10 AUGUST 2017		
Council Resolution			
Date Approved			
Date Last Amended	NEWLY ESTABLISHED BY-LAW		
Date for Next Review			
Date Published on Internet			

NUISANCES AND BEHAVIOUR IN PUBLIC PLACES BY-LAW, 2017

- 1. CHAPTER 2 OBJECTS OF BY-LAW
- 2. CHAPTER 3 APPLICATION
- 3. CHAPTER 4 PROHIBITED CONDUCT
- 4. CHAPTER 5 GENERAL POWERS OF THE MUNICIPALITY
- 5. CHAPTER 6 ENFORCEMENT
- 6. CHAPTER 7 OFFENCES AND PENALTIES
- 7. CHAPTER 8 GENERAL PROVISIONS

CHAPTER 1 INTERPRETATION

1.1. Definitions

In this By-law, unless the context otherwise indicates -

"Authorised official" means a person authorised to implement the provisions of this by-law, including but not limited to:-

- peace officers as contemplated in section 334 of the Criminal Procedure Act, 1977 (Act No. 51 of 1977);
- Municipal Traffic Officers as contemplated in the South African Police Services Act, 1995 (Act No. 68 of 1995); and
- Such employees, agents, delegated nominees, representatives and service providers of the Municipality as are specifically authorised by the Municipality in this regard
 - Provided that for the purposes of search and seizure, where such person is not a peace officer, such person must be accompanied by a peace officer;

"Head of Health" means the official of the Inkosi Langalibalele Local Municipality in charge of or responsible for the department of the Municipality dealing with matters relating to Public Health;

"motor-vehicle" means any self-propelled vehicle having an engine or motor as an integral part thereof or attached thereto and which is designed or adapted to be propelled by means of such engine or motor for the purposes of transportation on any road of one or more persons or any material, item, substance or object, and includes a trailer, motor-bike, quad-bike or earth-moving or earth-working vehicle, but excludes any vehicle which is controlled by a pedestrian, or any vehicle with a mass not exceeding 230 kilograms which is specially designed and constructed solely for mobility of any person suffering from some physical defect or disability;

"Municipal council" or **"council"** means the Inkosi Langalibalele Local Municipal council, a municipal council referred to in section 157(1) of the Constitution;

"Municipality" means Inkosi Langalibalele Local Municipality, as envisaged in terms of section 155(1) of the Constitution of South Africa and established in terms of Provincial Notice No. 14 (5)

"Municipal Manager" means a person appointed in terms of section 54A of the Municipal Systems Act as the head of administration of the municipal council;

"Nuisance" means any conduct or behaviour by any person or the use, keeping, producing, by-producing, harbouring or conveying, as the case may be, of any item, substance, matter, material, equipment, tool, vegetation or animal or causing or creating any situation or condition in or on private property or in a public place or anywhere in the Municipality which causes damage, annoyance, inconvenience or discomfort to the public or to any person, in the exercise of rights common to all or of any person;

"Overnight" means the period from 20h00 in the evening to 06h00 in the morning;

"Public place" means:

- a public road;
- any parking area, square, park, recreation ground, sports ground, sanitary lane, open space, beach, shopping centre on municipal land, unused or vacant municipal land or cemetery which has –
 - in connection with any subdivision or layout of land into erven, lots or plots, been provided, reserved or set apart for use by the public or the owners or occupiers of such erven, lots or plots, whether or not it is shown on a general plan, plan of subdivision or diagram;
 - o at any time been dedicated to the public;
 - been used without interruption by the public for a period of at least thirty years expiring after 31 December 1959; or
 - at any time been declared or rendered as such by the Municipality or other competent authority; or
 - a public transportation motor-vehicle, but will not include public land that has been leased or otherwise alienated by the Municipality;

"public road" means any road, street or thoroughfare or any other place (whether a thoroughfare or not) which is commonly used by the public or any section thereof or to which the public or any section thereof has a right of access, and includes –

- the verge of any such road, street or thoroughfare;
- o any bridge, ferry or drift traversed by any such road, street or thoroughfare;
- any other work or object forming part of or connected with or belonging to such road, street or thoroughfare;

"public transportation motor-vehicle" includes any train, bus, minibus or motor-vehicle travelling on land, water or in the air, conveying members of the public at a fee; and

"waste" means any substance, whether or not that substance can be reduced, reused, recycled and recovered:

- o that is surplus, unwanted, rejected, discarded, abandoned or disposed of;
- which the generator has no further use of for the purposes of production;
- that must be treated or disposed of; or
- that is identified as a waste by the Minister by notice in the *Gazette,* and includes waste generated by the mining, medical or other sector, but:
 - o a by-product is not considered waste; and
 - any portion of waste, once re-used, recycled and recovered, ceases to be waste.

1.2. Interpretation of By-law

If there is a conflict of interpretation between the English version of this By-law and a translated version, the English version prevails.

2. CHAPTER 2 OBJECTS OF BY-LAW

2.1. Objects of By-law

The objects of this By-law are to provide:

• Measures to regulate and control conduct or behaviour which causes or is likely to cause discomfort, annoyance or inconvenience to the public or users of any

public place, so as ensure that any such discomfort, annoyance or inconvenience is avoided, and where total avoidance is impossible or impractical, is minimised and managed;

- Certain conduct or behaviour within a public place in order to prevent nuisance; and
- Provide penalties for breach of its provisions.

3. CHAPTER 3 APPLICATION

3.1. Application of By-law

This By-law applies to all areas which fall under the jurisdiction of the Inkosi Langalibalele Local Municipality and is binding on all persons to the extent applicable.

4. CHAPTER 4 PROHIBITED CONDUCT

4.1. General prohibition and nuisance behaviour

4.1.1. No person may in a public place:

- act in a manner which is dangerous to life or which may damage property;
- unlawfully enter a public place to which access has been restricted in terms of this By-law or any other law;
- cause a nuisance;
- hold a gathering in contravention of the Regulation of Gatherings Act, 1993 (No. 205 of 1993); or
- behave in an indecent, offensive or objectionable manner.
- 4.1.2. No person may in a public place:
 - use abusive, threatening or foul language;
 - fight or act in a riotous or physically threatening manner;
 - urinate or defecate, except in a toilet;
 - bath or wash himself or herself, except in a bath or shower; or as part of a religious or cultural ceremony in an area where such ceremony is lawfully taking place provided no nuisance is caused thereby;
 - spit;
 - perform any sexual act;
 - appear in the nude or expose his or her genitalia; (h) consume any liquor or be in a state of intoxication
 - use any drugs or be under the influence of drugs;
 - solicit or importune any person for the purpose of prostitution, human trafficking or other illegal business;
 - engage in gambling;
 - start or keep a fire unless for the purposes of making a braai in an area where such activity is permitted, unless that person is authorised to make and keep such fire by the Municipality or in terms of law;
 - other than a peace officer or other official or person acting in terms of the law, deposit, pack, unpack or leave any goods or articles in a public place, or cause any goods or articles to be deposited, packed, unpacked or left in a public place, other than for a reasonable period during the course of the loading, off-loading or removal of such goods or articles;

- carry or convey through a public road any object, item, material or substance which, owing to its smell, noise, vibration, size or anything to do with its nature character or owing to the manner of its conveyance, is such that it causes or is likely to cause a nuisance, which includes but not limited to a carcass of an animal, any garbage, nightsoil, refuse, litter, rubbish or manure, unless carried or conveyed in a manner allowed by law and which does not cause a greater level of discomfort, inconvenience or annoyance than that allowed by any such law;
- discharge fireworks except in accordance with the By-law of the Municipality dealing with fire and other applicable law; (p) smoke in areas not designated for smoking; or (p) in any way cause a nuisance in a public place.
- 4.1.3. The Municipality may erect signage indicating prohibited or permissible conduct in a public place for the purposes of section 5.

4.2. Vegetation

- 4.2.1. No person may allow any tree or other growth on any premises under his or her control to interfere with:
 - any public service infrastructure; or
 - communal services infrastructure such as, but not limited to, overhead wires, storm-water drainage or sewage system; or
 - become a source of annoyance, danger, inconvenience or discomfort to persons using a public road.
- 4.2.2. The Municipality may by written notice direct the owner, occupier or person in control of premises contemplated in subsection (1) to prune or remove such tree or growth to the extent and within the period specified in such notice.
- 4.2.3. If the person contemplated in subsection (2) fails to take measures contemplated in the notice issued in terms of that subsection, the Municipality may act and recover costs from that person.
- 4.2.4. No person other than a duly authorised official of the Municipality may:
 - plant a tree or plant in a public place, or in any way cut down a tree or shrub in a public place or remove it therefore, except with the written permission of the Municipality;
 - climb, break or damage a tree growing in a public place; or
 - in any way mark or paint any tree growing in a public place or attach any advertisement or notice thereto.

4.3. Hanging of items on fences, walls, balconies or verandas

- 4.3.1. No person may dry, spread or hang washing, bedding, carpet, rags, or any other item:
 - in a public place;
 - over a fence or wall which borders the verge of a public road;
 - on premises in such a manner that it is visible from a public road; or
 - on a balcony or veranda in such a manner that it is visible from a public road.

4.4. Noise

- 4.4.1. No person may in a public place cause or permit to be caused any disturbance by shouting, screaming or making any other loud or persistent noise or sound, including amplified noise or sound, except where such noise or sound is emanating from:
 - an authorised public meeting, gathering, congregation or event; or
 - an emergency or rescue announcement, which noise or sound is normally associated with such meeting, gathering, congregation, event or situation and in accordance with the conditions of authorisation of any such meeting, gathering, congregation, event or situation.
- 4.4.2. No person may permit noise or sound from a private residence or business premises in his or her control to be audible to users, except for authorised commercial entertainment establishments on suitably zoned premises where noise or sound is normally associated with the normal use of such place and in accordance with the conditions of authorisation of that business.
- 4.4.3. No person may place or position any loudspeaker or any sound equipment at, near or outside the entrance or door of any premises for the purposes of using that loudspeaker or sound equipment to:
 - make any public announcements;
 - invite or lure customers or any persons into that premises or other premises; or
 - entertain any person who is in a public place.
- 4.4.4. No driver or person in control of a motor-vehicle may permit any amplified sound or noise to emanate from the motor-vehicle such that it is audible at a distance of more than 50 meters.
- 4.4.5. No person may blow, or cause to be blown, a hooter of a motor-vehicle in a public place in such a manner or frequency that it creates a nuisance, unless the blowing of a hooter is necessary to alert any pedestrian or any user of another motor-vehicle of any danger or to alert any user of a motor-vehicle to any act or to desist from an act which is connected with the flow of traffic or parking of motor-vehicles.
- 4.4.6. No person may rev the engine of a stationary motor-vehicle in such a way that it causes nuisance in a public place, provided that a person may rev an engine for the purposes of repairing such motor-vehicle which has broken down in or near a public place.

4.5. Litter

- 4.5.1. No person may within a public place, deposit, dump or discard any waste: in a manner that detracts from the cleanliness of such public place or which causes a nuisance; and
- 4.5.2. anywhere other than in a receptacle provided by the Municipality for that purpose.
- 4.5.3. No person may permit waste or litter from a private residence or business premises to be discarded, dumped, stored, kept or disposed of in such a manner that such waste or litter causes a nuisance.

4.6. Conduct regarding motor-vehicles

4.6.1. No person may in a public place:

- wash or clean any motor-vehicle, except in an area designated by the Municipality for that purpose; or
- effect any repairs to a motor-vehicle or boat, except where repairs are necessary for the purpose of removing such motor-vehicle from the place where it was involved in an accident or had a breakdown.
- 4.6.2. No person may in a public place:
 - sleep in a stationary motor-vehicle except in an emergency, or where such person is the driver of a public transportation motor-vehicle, is guarding a motor-vehicle, or is in a designated rest area; or
 - reside in a motor-vehicle for longer than 24 hours, unless that person sleeps for the purposes of resting after a long journey using that vehicle, provided that an authorised official may at any time direct that person to move the vehicle away from such place or to desist from sleeping or residing on the vehicle.

4.7. Skating, roller-skating and other dangerous acts

- 4.7.1. No person may on a public place skate on roller-skates or a skate-board or similar device except where permitted by the Municipality;
- 4.7.2. No person may in a public place do anything which may endanger the life or safety of any person or animal, including but not limited to shooting with a bow and arrow or catapult, or throwing a stone, stick or other projectile in, onto or across a public place: Provided that shooting with a pellet gun or similar object which is intended solely for recreational purposes is not prohibited if it is discharged safely.

4.8. Obstructing, blocking or disturbing of traffic and pedestrians

4.8.1. No person may

- in a public place, intentionally block or interfere with the safe or free passage of a pedestrian or motor-vehicle, unless to the extent authorised by law; or
- approach any pedestrian or a person inside a motor-vehicle on any public road or public road intersection or any other public place for the purposes of begging from such pedestrian or person in a motor-vehicle.
- 4.8.2. Any person, who unlawfully blocks, occupies or reserves a public parking space, or begs, stands, sits, lies in a public place, or does anything which hinders or disturbs the flow of pedestrian or road traffic must immediately cease to do so when directed by an authorised official.

4.9. Excavation in public places

- 4.9.1. No person may make or cause to be made an excavation, a pit, trench or hole in a public place:
 - except with the written permission of the Municipality; and

- otherwise than in accordance with the requirements prescribed by the Municipality or authorised in terms of the applicable by-law of the Municipality or any other law.
- 4.9.2. The provisions of subsection (1) do not prevent a person from erecting an umbrella or any other similar object in a public place provided that the manner in which it is erected does not result in damage to the vegetation or anything forming part of the public place concerned.

4.10. Weed-killers, herbicides, pesticides and other poisons

4.10.1.No person other than an authorised official or an authorised person who administers legally approved weed-killers, herbicides, poisons or pesticides may set or cast poison in any public place.

4.11. Municipal property

- 4.11.1.No person, unless authorised by the Municipality or in terms of any other law, may within a public place:
 - deface, damage, destroy or remove any property or part thereof which is affixed, placed or erected in or on a public place;
 - paint or draw graffiti or other form of art or hobby on any property which forms part of a public place;
 - erect, build or assemble any structure, including a hut, tent, screen, bulletin board, pole, stand or stage;
 - affix or place on any municipal property, or distribute, any printed matter; or
 - plug, tamper with, or in any way damage any plumbing, electrical, heating or other fixtures or installations.
- 4.11.2. The provisions of subsection (1) do not apply to any person who is employed or authorised by the Municipality for the purposes of fixing, repairs, demolishing, renovations or any such service for or on behalf of the Municipality.

4.13. Nuisance arising from the use of a premises

4.13.1. No occupier or owner of a premises may use or allow such premises to be used in a manner which creates or is likely to create a nuisance.

5. CHAPTER 5 GENERAL POWERS OF THE MUNICIPALITY

5.1. Goods and services offered for sale

- 5.1.1. The Municipality may, in terms of the By-law of the Municipality dealing specifically with informal trade, designate areas within public places, where marketing, display or offering for sale of any goods or services is prohibited or controlled in order to, amongst other reasons as contemplated in such By-law, constrain nuisances.
- 5.1.2. Subsection (1) does not apply to the selling of newspapers at intersections or to the sale of goods by non-governmental organisations or developmental organisations who may apply for exemption for all their traders.

5.1.3. Notwithstanding subsection (1), the Municipality may, in terms of the Bylaws contemplated in subsection (1), issue permits for the sale of goods or services, and in so doing, the Municipality may limit the number of permits for an area and stipulate such conditions as it may from time to time prescribe.

5.2. Designated areas

- 5.2.1. The Municipality may in relation to any public place, to the extent empowered by law– (a) designate a public place or part thereof for a specific function or use at designated times or at all times, and prohibit certain activities or conduct in respect of any such public place;
 - develop any public place in the interest of the public;
 - erect, construct, establish or demolish municipal property; and
 - exercise any other power reasonably necessary for the discharge of its obligations in terms of this By-law relating to the management of public places or otherwise in terms of any other law.

5.3. Restricted access

- 5.3.1. The Municipality may, by appropriate signage, restrict access to any part of a public place for a specified period of time to–
 - protect any aspect of the environment within a public place;
 - reduce vandalism and the destruction of property;
 - improve the administration of a public place;
 - develop a public place;
 - enable a special event which has been permitted in terms of this Bylaw or any other law to proceed; or
 - undertake any activity which the Municipality reasonably considers necessary or appropriate to achieve the purposes of this By-law.

6. CHAPTER 6 ENFORCEMENT

6.1. Powers of authorised officials

- 6.1.1. The authorised official may, in respect of premises, at all reasonable times enter any premises on which a nuisance in terms of this By-law occurs or is alleged to occur or to have occurred and:
 - inspect or monitor the premises and question the person in control of premises;
 - serve any compliance notice to the person in control;
 - take photos of any items used in the premises to cause a nuisance; and
 - take samples or other evidence in respect of any nuisance caused.
- 6.1.2. A duly authorised official may, in respect of a nuisance caused or alleged to be caused in a public place, instructs a person to cease an act or conduct which causes such nuisance, with immediate effect.
- 6.1.3. it appears to the authorised official that it is not possible for the offending person to comply with his or her instructions forthwith, the enforcement officer must issue a warning notice in the form prescribed by the

Municipality, instructing the offending person to cease an act or conduct causing nuisance within a reasonable time period.

- 6.1.4. then issuing a warning notice the authorised official must procure the signature of the offending person confirming receipt of a warning notice.
- 6.1.5. The authorised official must inform the offending person that:
 - a signature of the offending party in terms of subsection (3) does not on its own constitute an admission of guilt; and
 - it is an offence in terms of this By-law to refuse to sign a warning issued by an authorised official.

7. CHAPTER 7 OFFENCES AND PENALTIES

7.1. Offences

- 7.1.1. A person commits an offence if he or she:
 - contravenes any provision of this by-law;
 - contravenes any conditions, restrictions or prohibitions imposed in terms of this by- law;
 - fails to comply with the terms of any notice or signage displayed in terms of this by- law;
 - obstructs, hinders, or in any manner interferes with an authorised official who is acting or entitled to act in terms of this by-law; or
 - fails to obey any lawful instruction or direction given to him or her in terms of this by-law.
- 7.1.2. A person is guilty of a continuing offence if he or she continues with an offence after notice has been served on him or her in terms of this By-law requiring him or her to cease committing such offence.

7.2. Penalties

- 7.2.1. Any person who is convicted of an offence under this By-law is be liable to a fine of an amount not exceeding R10 000 or to imprisonment for a period not exceeding 2 years, or to both such fine and imprisonment.
- 7.2.2. In the case of a continuing offence, an additional fine of an amount not exceeding R100 or imprisonment for a period not exceeding 10 days, for each day on which such offence continues or both such fine and imprisonment, will be imposed.

8. CHAPTER 8 GENERAL PROVISIONS

8.1. Appeals

8.1.1. A person whose rights are affected by a decision taken by the Municipality in terms of this By-law may appeal against that decision in terms of the Appeals provision contained in the Local Government: Municipal Systems Act, 2000 (Act No. 32 of 2000) by giving written notice of the appeal and reasons thereof to the municipal manager within 21 (twenty one) days of the date of the notification of the decision.

- 8.1.2. The municipal manager must promptly submit the appeal to the appropriate appeal authority.
- 8.1.3. The appeal authority must commence with an appeal within 6 (six) weeks and decide the appeal within a reasonable period.
- 8.1.4. The appeal authority must confirm, vary or revoke the decision, but no such variation or revocation of a decision may detract from any rights which may have accrued as a result of the decision.
- 8.1.5. The appeal authority must furnish written reasons for its decision on all appeal matters.
 - All appeals lodged are done so in terms of the Local Government: Municipal Systems Act, 2000 (Act No. 32 of 2000) and not in terms of this by-law.
 - Where a conviction has been affirmed by a court of law and the accused wishes to appeal such conviction, the appeal must take place in terms of the court's appeal process and not in terms of subsections (1) to (5).

8.2. Delegations

- 8.2.1. Subject to the Constitution and applicable national and provincial laws, any:
 - power, excluding a power referred to in section 160(2) of the Constitution;
 - function; or
 - duty conferred, in terms of this By-law, upon the council, or on any of the Municipality's other political structures, political office bearers, councillors or staff members, may be delegated or sub-delegated by such political structure, political office bearer, councillor, or staff member, to an entity within, or a staff member employed by, the Municipality.
 - The delegation in terms of sub-section (1) must be effected in accordance with the system of delegation adopted by the council in accordance with section 59(1) of the Local Government: Municipal Systems Act, 2000 (Act No.32 of 2000), subject to the criteria set out in section 59(2) of said Act.
 - Any delegation contemplated in this section must be recorded in the Register of Delegations, which must contain information the:
 - entity or person issuing the delegation or sub-delegation;
 - o recipient of the delegation or sub-delegation; and
 - conditions attached to the delegation or sub-delegation.

8.3. Short title and commencement

This by-Law is called the Nuisances and Behaviour in Public Places by-law, 2017 and takes effect on the date of publication thereof in the *Provincial Gazette* or as otherwise indicated in the notice thereto.

<section-header></section-header>			
Policy Name	PUBLIC TRANSPORT BY-LAW		
Policy Number			
Status (1 st Draft)	DRADT		
Date	10 AUGUST 2017		
Council Resolution			
Date Approved			
Date Last Amended	NEWLY ESTABLISHED BY-LAW		
Date for Next Review			
Date Published on Internet			

PUBLIC TRANSPORT BY-LAW, 2017

1. INTENT OF THE BY-LAW

To provide for the establishment and operation of mini-bus taxi, midi bus taxi and bus ranks, stops and holding areas on municipal property; to provide for the issuing of permits to use public transport facilities; to regulate the operation of public transport facilities; to regulate metered taxis; to regulate the behaviour of drivers, conductors and passengers at public transport facilities; to prohibit certain conduct; to create offences and penalties; to provide for the repeal of laws and savings; and to provide for matters incidental thereto.

2. PREAMBLE

WHEREAS:

Everyone has the right to an environment that is not harmful to their health or wellbeing in terms of section 24(a) of the Constitution;

There is a need to regulate public transport within the area of the Inkosi Langalibalele Local Municipality in order to ensure the well-being and safety of passengers and the efficient and effective operation of the public transport industry;

The Municipality has competence in terms of Part B of Schedule 4 of the Constitution relating to such matters as municipal public transport and in terms of Part B of Schedule 5 to such matters as municipal roads, and traffic and parking;

The Inkosi Langalibalele Local Municipality has competence, in terms of the section 156 (2) of the Constitution of the Republic of South Africa, to make and administer By-laws for the effective administration of the matters which it has the right to administer;

The Inkosi Langalibalele Local Municipal council, acting in terms of section 156 read with Schedule 5 (Part B) of the Constitution of the Republic of South Africa, and read with section 11 of the Local Government: Municipal Systems Act, 2000 (Act No. 32 of 2000), hereby makes the following By-law:

TABLE OF CONTENTS

CHAPTER 1: INTERPRETATION

CHAPTER 2: PUBLIC TRANSPORT FACILITIES

CHAPTER 3: PERMITS

CHAPTER 4: METERED TAXIS

CHAPTER 5: BEHAVIOUR OF DRIVERS, CONDUCTORS & PASSENGERS

CHAPTER 6: TUK-TUKS AND OTHER NOVELTY VEHICLES

CHAPTER 7: ENFORCEMENT

CHAPTER 8: MISCELLANEOUS PROVISIONS

CHAPTER 1 INTERPRETATION

Definitions

1. In this By-law, unless the context indicates otherwise –

"Authorised official" means a person authorised to implement the provisions of this By-law, including but not limited to:-

- peace officers as contemplated in section 334 of the Criminal Procedure Act, 1977 (Act No. 51 of 1977);
- municipal or metropolitan police officers as contemplated in the South African Police Services Act, 1995 (Act No. 68 of 1995);
- such employees, agents, delegated nominees, representatives and service providers of the Municipality as are specifically authorised by the Municipality in this regard: Provided that for the purposes of search and seizure, where such person is not a peace officer, such person must be accompanied by a peace officer;
- persons authorised in terms of the National Road Traffic Act, 1996 (No. 93 of 1996); and
- persons authorised in terms of the National Land Transport Act, 2009 (No. 05 of 2009)

"**Bib**" means a garment which fits around the chest of a person, has a recognisable insignia identifying the person as a conductor and which is approved by the Head of Department;

"**Bus**" means a public motor vehicle designed or lawfully adapted by a registered manufacturer in compliance with the National Road Traffic Act, 1996 (Act No. 93 of 1996) to carry more than 35 seated passengers excluding the driver;

"**Bus association**" means an association of bus owners which has been recognised by the provincial regulatory entity or other relevant authority;

"**Bus rank**"" means a facility set aside by the Municipality in terms of this By-law for the exclusive use of buses, at which buses may pick up passengers and drop off passengers;

"Bus holding area" means a place, other than a rank, where a bus remains until space for it is available at a rank or stopping place;

"Bus stop" means a place designated by the Municipality, other than a bus rank, where a bus may stop to pick up or drop off passengers or lay-by;

"Conductor"" means a person who renders a conductor service to public transport drivers and passengers, including:

- soliciting and touting for business;
- controlling and managing access to vehicles; and
- collecting fares, except where a smart card or other non-cash based payment mechanism has been implemented;

"**Disc**" means a disc or other means of identification issued by the Municipality to the holder of a public transport facility permit;

"**Driver**" means a driver as defined in the National Road Traffic Act, 1996 (Act No. 93 of 1996);

"Head of Department" means the person-

- authorised to act in that capacity; or
- any other officer of the Municipality nominated by it to discharge all or part of the functions of the Head of Department under this By-law to the extent of such nomination;

"Kerb line" means the boundary between the shoulder and the verge or in the absence of a shoulder, the part between the edge of the roadway and the verge; **"marshal"** means a person appointed by a metered taxi association, mini-bus taxi association or a bus association to manage and co-ordinate the flow of vehicles and passengers in a public transport facility;

"Metered taxi" means a motor vehicle designed for conveying passengers and which is fitted with a taxi meter which records distance travelled or time taken in undertaking a journey;

"**Metered taxi association**" means an association of metered taxi owners which has been recognised by the provincial regulatory entity or other relevant authority;

"**Midi-bus**" means a motor vehicle designed or lawfully adapted by a registered manufacturer in compliance with the National Road Traffic Act, 1996 (Act No. 93 of 1996) to carry from 19 to 35 seated passengers, excluding the driver;

"**Mini-bus**" means a motor vehicle designed or lawfully adapted by a registered manufacturer in compliance with the National Road Traffic Act, 1996 (Act No. 93 of 1996) to carry from 9 to 18 seated passengers, excluding the driver;

"Mini-bus taxi" means either a mini-bus or midi-bus used to carry passengers at a fee;

"**Mini-bus taxi association**" means an association of mini-bus taxi owners which has been recognised by the provincial regulatory entity or other relevant authority;

"Mini-bus taxi holding area" means a place, other than a rank, where a mini-bus taxi remains until space for it is available at a rank or stopping place;

"**Mini-bus taxi rank**" means a facility set aside by the Municipality in terms of this By- law for the exclusive use of mini-bus taxis at which mini-bus taxis may pick up passengers and drop off passengers;

"**Mini-bus taxi stop**" means a place designated by the Municipality, other than a mini- bus taxi rank, where a mini-bus taxi may stop to pick up or drop off passengers; "**municipal council**" or "**council**" means the Inkosi Langalibalele

Municipal Council, a municipal council referred to in section 157(1) of the Constitution;

"**Municipality**" means the Inkosi Langalibalele Local Municipality, envisaged in terms of section 155(1) of the Constitution of South Africa and established in terms of Provincial Notice No. 14 (5)

"Municipal Manager" means a person appointed in terms of section 54A of the Municipal Systems Act as the head of administration of the municipal council;

"**Municipal property**" means property owned by, leased by or under the control of the Municipality

"**Novelty vehicle**" means any pedal powered or motor powered vehicle operating on a public road and excludes a conventional or ordinary motor vehicle;

"**Operate**" means, in relation to a motor vehicle, to use or drive a vehicle, or to permit a vehicle to be used or driven;

"Operator" means a public transport operator, as defined in the National Road Traffic Act, 1996 (Act No. 93 of 1996), being a person carrying on the business of a public passenger road transport service;

"**Operating licence**"" means an operating licence as defined in section 1 of the National Land Transport Act, 2009 (Act No. 5 of 2009);

"Owner"" in relation to a vehicle, means-

- the person who has the right to the use and enjoyment of a vehicle in terms of the common law or a contractual agreement with the title holder of such vehicle;
- any person referred to in paragraph (a), for any period during which such person has failed to return that vehicle to the title holder in accordance with the contractual agreement referred to in paragraph (a); or
- a motor dealer who is in possession of a vehicle for the purpose of sale, and who is registered as such in accordance with the regulations under section 4 of the National Road Transportation Act, 1996 (Act No. 93 of 1996), and ""owned"" or any like word has a corresponding meaning;

"**Park**" means to keep a vehicle, whether occupied or not, stationary for a period of time longer than is reasonably necessary for the actual loading or unloading of persons or goods, but does not include any such keeping of a vehicle by reason of a cause beyond the control of the person in charge of such vehicle;

"**Passenger**" means any person in or on a public transport vehicle who pays for the service of being carried from one place to another, as well as any person in or on public transport who is exempt from payment because of his or her office, but does not include the driver or the conductor;

"Permit" means a"permit" as defined in section 1 of the National Land Transportation Act, 2009 (Act No. 5 of 2009);

"Public road" means any road, street or thoroughfare or any other place (whether a thoroughfare or not) which is commonly used by the public or any section thereof or to which the public or any section thereof has a right of access, and includes—

- the verge of any such road, street or thoroughfare;
- any bridge, ferry or drift traversed by any such road, street or thoroughfare; and
- any other work or object forming part of or connected with or belonging to such road, street or thoroughfare;

"Public transport facility" means a bus rank, bus holding area, bus stop, mini-bus taxi rank, mini-bus taxi holding area and mini-bus taxi stop;

"Public transport facility permit"" means -

- in relation to metered taxis, a permit issued in terms of this By-law enabling the permit holder to drive a metered taxi into a public transport facility;
- in relation to buses, a permit issued in terms of this By-law enabling the permit holder to drive a bus into a bus rank, bus holding area and bus stop; and (c) in relation to mini-bus taxis, a permit issued in terms of this By-law enabling the permit holder to drive a mini-bus into a mini-bus taxi rank, mini-bus taxi holding area and mini-bus taxi stop;

"Public transport facility permit holder" means a person to whom a public transport facility permit has been issued in terms of this By-law;

"**Public transport vehicle**" means a mini-bus taxi, a midi-bus taxi, a metered taxi or a bus;

"**Roadway**" means that portion of a road, street or thoroughfare improved, constructed or intended for vehicular traffic which is between the edges of the roadway;

"Route" means the roads that are traversed by a vehicle from point of origin to point of final destination or, in the case of road-based transport, where no roads are clearly demarcated, the route followed by the particular vehicle as described with reference to landmarks or beacons;

"**Shoulder**"" means that portion of a road, street or thoroughfare between the edge of the roadway and the kerb line;

"**Special event**" means an event as defined in the Safety at Sports and Recreational Events Act, 2010 (Act No. 2 of 2010), namely sporting, entertainment, recreational,

religious, cultural, exhibitional, organisational or similar activities hosted at a stadium, venue or along a route or within their respective precincts;

"Tuk-tuk" means a three-wheeled motor vehicle designed or modified solely or principally for conveying not more than three seated persons, including the driver; and

"Vehicle"" means any self-propelled vehicle includes— a trailer; and (b) a vehicle having pedals and an engine or an electric motor as an integral part thereof or attached thereto and which is designed or adapted to be propelled by means of such pedals, engine or motor, or both such pedals and engine or motor, but does not include—

- any vehicle propelled by electrical power derived from storage batteries and which is controlled by a pedestrian; or
- any vehicle with a mass not exceeding 230 kilograms and specially designed and constructed, and not merely adapted for the use of any person suffering from some physical defect or disability and used solely by such person.

2. Interpretation of By-law

If there is a conflict of interpretation between the English version of this By-law and a translated version, the English version prevails.

3. Objects of By-law

3.1. The objects of this By-law are to regulate the operation of-

- Mini-bus taxi ranks, metered taxi ranks and bus ranks to ensure the efficient and effective operation of public transport;
- Mini-bus taxis, buses and metered taxis from public transport facilities in a way that ensures the health, safety and well-being of passengers; and
- Mini-bus taxis, buses and metered taxis to ensure the efficient, effective and fair operation of these public transport vehicles.

4. Application of By-law

4.1.This By-law applies to all areas which fall under the jurisdiction of the Inkosi Langalibalele Local Municipality and is binding on all persons to the extent applicable.

5. CHAPTER 2 PUBLIC TRANSPORT FACILITIES

5.1. Establishment of public transport facilities

5.1.1. The Head of Department may-

- Set apart and establish public transport facilities on municipal property as identified in the Integrated Development Plan; and
- Extend, reduce or disestablish any public transport facility.

- 5.1.2. The Head of Department may, in emergencies or in order to cater for special events, set aside and establish temporary public transport facilities on municipal property.
- 5.1.3. No person may establish a private public transport facility with written approval from the municipality.

5.2. Public transport facility rules

The Municipality may, when establishing a public transport facility, make rules regarding the operation of that facility after consultation with relevant Taxi Associations and at any time thereafter amend or replace those rules.

5.3. Queuing at public transport facilities

- **5.3.1.** No owner or driver of a public transport vehicle shall allow that vehicle to stand or stop in–
 - any part of a public transport facility other than an area demarcated by road traffic markings or signs as a loading bay; or
 - a loading bay demarcated as a loading bay for a particular route if that vehicle is not authorised to travel that route.
- **5.3.2.** Every driver of a public transport vehicle shall obey any road traffic markings or signs regarding queuing in the facility, as well as any lawful instructions issued by a marshal in this regard.

5.4. Vehicles to be in good working order

No person may stop a vehicle in a public transport facility or cause or permit the vehicle to remain in a public transport facility, where the vehicle is not being used to convey passengers due to its unroadworthy condition.

5.5. Washing and servicing vehicles at public transport facilities

No person may –

- undertake any repair or maintenance on a motor vehicle at a public transport facility; or
- wash any motor vehicle at a public transport facility, except at a wash bay at the facility that has been designated for this purpose.

5.6. Abandonment of vehicles

No driver of a public transport vehicle may:

- abandon his or her vehicle; or
- allow any unauthorised person to drive the vehicle.

5.7. Marshals

- 5.7.1. Subject to sub-sections (2) and (3), a metered taxi association, mini-bus taxi association or bus association may appoint one or more marshals at a public transport facility to undertake the following duties:
 - in respect of passengers:

- (i) to regulate queuing according to the appropriate priority and route destination systems;
- (ii) to ensure the orderly loading of passengers;
- (iii) to control the number of passengers per vehicle to prevent overloading and to ensure equal opportunities for drivers;
- (iv) to direct passengers and to provide information about the activities of the public transport vehicles operating at that facility or other facilities; and
- (v) to inform drivers about expected passenger demand and any other related matters; and
- in respect of public transport vehicles:

(vi) to control the arrival of vehicles at public transport facilities;

- (vii) to allow only public transport facility permit holders to enter the facilities; (iii) to coordinate the movement of public transport vehicles between loading and holding areas;
- (v) to control public transport vehicle departures according to loading patterns;
- to direct public transport vehicles to holding areas and to redirect them to ranks.
- 5.7.2. If a public transport facility or a portion of it has been allocated exclusively to a particular mini-bus taxi association or bus association, only that association may appoint marshals in respect of that particular facility or portion of it.
- 5.7.3. In the case of a dispute about which association is entitled to appoint a marshal or marshals at a particular public transport facility, the metered taxi forum, mini-bus taxi forum or bus forum, as the case may be, must decide on the issue.
- 5.7.4. The Municipality may lay down a code of conduct for marshals at public transport facilities and amend the code from time to time.
- 5.7.5. No person may act as a marshal at a public transport facility unless the metered taxi association, mini-bus taxi association or bus association concerned has appointed him or her in writing. Any person acting as marshal or purporting to act as marshal must, on the instruction of an authorised official, produce the document in terms of which he or she was appointed as marshal.
- 5.7.6. The document referred to in subsection (5) must bear the-

(a) name of the marshal;

(b) name of the association that appointed the marshal; and

(c) signature and designation of the authorising officer of the association concerned.

5.7.7. No owner or driver of a public transport vehicle, metered taxi association, mini-bus taxi association or bus association, may appoint any armed security guard to provide services in respect of any public transport facility without obtaining written permission from the municipality.

5.8. Stops and holding areas

5.8.1. A driver of a public transport vehicle may-

- park a metered taxi, mini-bus taxi or a bus only at a special parking place or holding area designated for that type of vehicle; and
- pick up or drop off passengers only at a rank, special parking place or a stop designated for that type of vehicle.

5.9. **Re-direction to holding areas**

If a marshal indicates that no space is available at a mini-bus taxi rank, mini bus taxi stop, bus rank or bus stop at any particular time, metered taxis, minibus taxis or buses, as the case may be, must be parked at a holding area specified by the marshal or any authorised official.

5.10. Mini-bus taxi forums, metered taxi forums and bus forums

- 5.10.1. The Municipality may establish a mini-bus taxi forum, metered taxi forum and a bus forum to make recommendations to it on matters relevant to the mini-bus taxi, metered taxi and bus industries in general.
- 5.10.2. Any mini-bus taxi association, metered taxi association or bus association may become a member of the relevant mini-bus taxi forum, metered taxi forum or bus forum.

5.11. Duty of bus driver to stop

- 5.11. If a bus operating on a bus route is carrying less than the maximum number of passengers that the bus is lawfully entitled to carry, and the driver of the bus sees a person waiting at a bus stop, apparently intending to get on the bus, the driver must, subject to subsection (2), stop the bus at the bus stop, as close as possible to the kerb or edge of the public road, in order to enable the person to get on.
 - 5.12. The driver of a bus that has a notice that it is an "express", "limited stop" or "special vehicle" is not required to stop until reaching the destination specified by the notice.
- 5.13. No driver of a bus may stop the bus to pick up a passenger at a place that is not a demarcated bus stop.
- 5.14. A conductor (if there is one) of a bus may not allow a person to get on a bus, and no person may get on a bus, at any place that is not a demarcated stopping place or stand.

5.15. Fares

5.15.1. All public transport vehicles entering a public transport facility must display a suitable sign on the left hand door or left hand side of the vehicle showing in legible characters:

- the tariff of fares;
- the number of passengers the vehicle is permitted to carry; and
- the registration number of the vehicle.

6. CHAPTER 3 PERMITS

6.1. Prohibition on entering a public transport facility without a permit

- 6.1.1. No person operating a public transport vehicle or private vehicle may enter or park at a public transport facility without–
 - a valid public transport facility permit or rank permit in respect of the vehicle which is entering the facility; and
 - a valid disc, displayed on the vehicle concerned in terms of this by-law.
- 6.2. No person operating a public transport vehicle from outside the jurisdiction of the Municipality may enter a public transport facility without obtaining a valid public transport facility permit and disc.
- 6.3. The Municipality-
 - must issue rank permits in line with the Integrated Public Transport Plan and the related Operating Licence Strategy; and
 - may issue distinct rank permits and discs in respect of public transport vehicles which operate from outside its jurisdiction.

6.4. Application for public transport facility permit

6.4.1. A person may apply for a public transport facility permit if-

- he or she owns a metered taxi, mini-bus taxi, metered taxi or a bus, as the case may be;
- he or she has been issued an operating license in respect of routes serviced by the public transport facility concerned;
- the metered taxi, mini-bus taxi or bus in respect of which the application is submitted has a valid certificate of roadworthiness;
- the proposed driver has a valid driving licence;
- he or she does not have any outstanding warrants for the non-payment of traffic fines;
- he or she does not owe any other monies to the Municipality; and (g) he or she has a valid professional drivers permit.
- 6.4.2. An application for a public transport facility permit must be on the form prescribed by the Head of Department.
- 6.4.3. No person may be issued with a public transport facility permit, unless he or she provides—
 - a certified copy of a valid public transport operating licence issued by the relevant regulatory entity;
 - a certified copy of a valid certificate of road worthiness in respect of the mini-bus taxi concerned, as required in terms of regulation 138 of the regulations made in terms of the National Road Traffic Act 93 of 1996;
 - a certified copy of a valid identification document or a temporary identity document issued by the Department of Home Affairs for the

owner or the operator (if a temporary identification document is used, it must be accompanied with a passport photo of the owner or the operator thereof);

- proof of registration and licensing of the motor vehicle concerned in terms of Section 14 of the National Road Traffic Act 93 of 1996;
- an original letter of support from the relevant metered taxi association, mini-bus taxi association or bus association.
- 6.4.4. A public transport facility permit not collected within 6 months lapses, unless a written extension of time has been requested and granted by the Municipality.
- 6.4.5. If a public transport facility permit is issued contrary to the provisions of this By-law, the permit-holder must, on demand by the Municipality, immediately deliver the public transport facility permit and disc to the Municipality.
- 6.4.6. The Head of Department must consider any application for a public transport facility permit and may -
 - approve it subject to any conditions;
 - request that additional information be furnished within a specified time frame; or (c) reject the application and provide reasons for the rejection.
- 6.4.7. The Head of Department may take into account the following factors when considering an application for a public transport facility permit or rank permit:(a) the need to give preference to— (i) applicants who are from previously disadvantaged background; (ii) unemployed applicants;
 - New entrants; and
 - Applicants who do not share a household with an existing permitholder, unless the applicant is not a dependant of or financially reliant upon that permit-holder; and
 - Whether the applicant has been convicted of an offence relating to a contravention of this By-law, the National Road Traffic Act, 1996 (No. 93 of 1996) and the National Land Transport Act, 2009 (No. 05 of 2009) or any other offence related to public transport.
- 6.4.8. The Head of Department may refuse a public transport facility permit, subject to section 84(6) of the National Road Traffic Act, 1996 (Act No. 93 of 1996) and the provisions of this By-law, on the grounds that there is insufficient ranking space in the mini-bus taxi rank concerned.
- 6.4.9. A person who knowingly supplies incorrect information when applying for a public transport facility permit commits an offence.
- 6.4.10. The Head of Department may, when issuing a public transport facility permit, impose any reasonable conditions regarding the use of the public transport facility permit concerned.
- 6.4.11. A public transport facility permit is valid for a period of 12 months from the date it was issued and must specify the following:
 - The rank or ranks to which the public transport facility permit applies;
 - The make and registration number of the public transport vehicle;
 - The relevant operating licence number; and
 - The routes on which the public transport vehicle is permitted to operate.

6.4.12. The Head of Department must issue separate public transport facility v permits for each public transport vehicle.

7. Discs

- 7.1. A disc containing the particulars of the public transport facility permit must be-
 - Issued with every public transport facility permit; and
 - Immediately attached to the public transport vehicle concerned as contemplated in subsection (2).
- 7.2. Discs must be attached as follows:
 - if the public transport vehicle is fitted with a clear windscreen, the disc must be attached on the left-hand front inside of the windscreen-
 - in a conspicuous place;
 - in an upright position;
 - with the printed side facing to the front in such a way that the particulars on the disc are clearly legible to any person standing on the left front side of the public transport vehicle; and
 - if the public transport vehicle is fitted with a tinted or smoked glass windscreen, the disc must be attached on the left-hand front outside of the windscreen–
 - in a watertight holder;
 - in a conspicuous place;
 - with the printed side facing to the front in such a way that the particulars on the disc are clearly legible to any person standing on the left front side of the mini-bus taxi.
- 7.3. The public transport facility permit holder must ensure that discs are at all times displayed in accordance with this By-law.

7.4. Duplicate public transport facility permits and discs

- 7.4.1. If a public transport facility permit holder-
 - satisfies the Municipality, by affidavit, that a public transport facility permit or a disc has been lost or destroyed; or
 - produces a public transport facility permit or disc that has been damaged to the extent that the letters and figures on it are no longer clearly legible,
 - the Municipality must, after the public transport facility permit holder has applied for a duplicate permit or disc on the prescribed form and has paid the prescribed fee, issue him or her with a duplicate permit or disc that is clearly endorsed with the word "duplicate".
- 7.4.2. The public transport facility permit holder must immediately attach the duplicate disc to the vehicle concerned in accordance with section 19.
- 7.4.3. If a mini-bus taxi is being operated without a disc, it is presumed that the owner or operator does not have a valid public transport facility permit until

he or she proves to an authorised official that he or she does have such a public transport facility permit or has applied for a duplicate disc.

- 7.4.4. A person commits an offence if he or she-
 - unlawfully produces or duplicates a public transport facility permit or disc;
 - attaches an unauthorised disc onto a public transport vehicle; or
 - operates a public transport vehicle on which a disc is in any way concealed, obscured, or has become illegible, unless such concealment, obscurity or illegibility is temporary owing to a cause beyond the control of the person who operates the vehicle.
- 7.4.5. No person may forge, imitate, deface, mutilate, alter or make a mark upon, a public transport facility permit.
- 7.4.6. In the event that this section is contravened or any other provision of this By-law, authorised officers may take appropriate action including confiscating unauthorised discs.

8. Rights of public transport facility permit holders

- 8.1. A public transport facility permit entitles an owner or operator to enter a public transport facility in the public transport vehicle referred to in the public transport facility permit and on the accompanying disc.
- 8.2. A public transport vehicle owner or operator may not enter or park at a public transport facility in any motor vehicle other than the vehicle referred to in his or her public transport facility permit and disc.

9. Public transport facility fees

- 9.1. The Municipality is entitled to charge any:
 - public transport facility permit-holder, an annual public transport facility permit fee and
 - person who applies for a duplicate public transport facility permit or disc, a duplicate fee.
- 9.2. The Municipality is entitled, from time to time, to fix the amount of the application fee, the annual public transport facility permit fee and the duplicate fee.
- 9.3. If a public transport facility permit is issued part way through a year then the annual public transport facility permit fee must be reduced proportionately.

10. Change of address or status

- 10.1. Subject to section 77 of the National Land Transport Act, 2009 (Act No. 5 of 2009), a public transport facility permit holder must give written notice to the Municipality:
 - of any change in his or her address;
 - if he or she sells or otherwise disposes of the public transport vehicle in respect of which the public transport facility permit was issued and, if the vehicle has been sold or disposed of,

- the name and address of the person to whom it was disposed of; and
- reason for selling or disposing of the vehicle, within 10 days of happening of the event.
- 10.2. The permit holder must, at the same time as giving notice in terms of subsection (1), submit his or her public transport facility permit and disc to the Municipality for amendment.
- 10.11. If a public transport facility permit is damaged in a manner that the particulars thereon cannot reasonably be ascertained, the holder of a damaged public transport facility permit must submit it to the Municipality and the authorised official may replace such damaged public transport facility permit at the cost of the holder of the rank disc.

11. **Amendment of particulars**

- 11.1. If the Municipality believes that the information contained in a public transport facility permit or disc is incorrect, the Municipality may, notwithstanding anything to the contrary in this by-law:
 - notify the public transport facility permit holder concerned;
 - require him or her to give a satisfactory explanation; and
 - require him or her to return the public transport facility permit or disc for amendment, not later than 10 days after the date of notification.
- 11.2. When a public transport facility permit or disc is surrendered for it to be amended in terms of this section, the Municipality must provide the public transport facility permit holder with a temporary public transport facility permit or disc, which is valid until the amended public transport facility permit or disc is returned to the public transport facility permit holder.

13. **Temporary substitution of a public transport vehicle**

- **13.1.** A public transport facility permit-holder may, subject to the prior written approval of the Municipality, temporarily substitute another vehicle for the public transport vehicle in respect of which the public transport facility permit was issued if that vehicle has become defective or has been damaged in an accident.
- 13.2. The temporary substitution of another vehicle as contemplated in subsection (1) is subject to–
 - a maximum period of 180 days; and
 - The public transport facility permit, disc and the Municipality's written approval of the substitution being kept at all times with the substitute vehicle for the period of the substitution.

14. Transfer of public transport facility permits

- 14.1. A permit is not freely transferable, but may be transferred with the Municipality's written consent in the event of the:
 - retirement, permanent incapacity or death of the public transport facility permit holder;
 - sale of the public transport facility permit holder's business;
 - sale of the vehicle to which the permit relates;

- provisional or final sequestration of the public transport facility permit holder's estate; or
- Liquidation of the public transport facility permit holder, if the permit holder is a company or a close corporation.
- 14.2. The successor in title, executor, trustee, liquidator or curator of the public transport facility permit holder, as the case may be, may, in the circumstances mentioned in subsection (1), apply to the Municipality for transfer of the relevant public transport facility permit, for the unexpired period of the public transport facility permit.
- 14.3. The Head of Department is entitled to demand satisfactory proof from the permit-holder that the requirements of subsection (1) have been met.
- 14.4. If the Head of Department consents to the transfer of a public transport facility permit, the Head of Department may impose such requirements as he or she deems fit.

15. Suspension and withdrawal of a public transport facility permit

- 15.1. A public transport facility permit lapses with effect from the date on which the relevant operating licence, certificate of road worthiness, public road carrier permit lapses or is cancelled.
- 15.2. The Municipality may suspend the public transport facility permit for a public transport vehicle for a specific period or withdraw the public transport facility permit if—
 - The owner of the public transport vehicle does not—
 - Comply with a lawful instruction issued in terms of this by-law;
 - Maintain the vehicle at all times in sound running condition and repair;
 - timeously pay all fines related to the use of the public transport facility;
 - An authorised official inspects the vehicle and finds that the vehicle
 - Is constructed in such a way, or is in such a condition, that the vehicle is not safe for the number of passengers that it is authorised to carry
 - Does not comply with the requirements of this By-law;
 - The owner of the vehicle breaches—
 - Any conditions of his or her public transport facility permit;
 - Public transport facility rule;
 - Any other provision of this By-law or of any other law;
 - The owner is found to have wilfully supplied incorrect information to the Municipality when required to provide that information; or
 - The operating licence is suspended or withdrawn.
- 15.3. If the Head of Department believes that there are grounds for believing that a public transport facility permit should be suspended or withdrawn, the following procedure must be followed:
- 15.4. the Municipality must give the public transport facility permit holder and any mini- bus taxi association, metered taxi association or bus association of which the public transport facility permit holder is a member, at least 21 days written notice by hand delivery or by registered mail of the Municipality's intention to suspend or withdraw the public transport facility permit;
- 15.5. the notice referred to in subsection (a) must include-

- a statement setting out the nature of the proposed action;
- the reasons for the proposed action;
- an invitation to make written representations on the matter;
- an address at which representations may be submitted; and
- the date, time and place of a hearing (which may not be less than 15 days from the date of the notice) to consider the suspension or withdrawal, and an indication that the public transport facility permit holder may submit representations and appear at the hearing;
- the public transport facility permit holder must be given an opportunity to, either personally or through his or her duly authorised representative, appear at a hearing and to make representations before the Head of Department;
- if a public transport facility permit holder wishes to appear at a hearing and to oppose the proposed action, he or she must, within 7 days of receiving the notice or within a further period that the Municipality may allow, submit representations in writing by hand or by registered mail to the address indicated in the notice; and (e) after the hearing, the Head of Department must give a ruling on whether or not to suspend or withdraw the public transport facility permit and must give the public transport facility permit holder its reasons for the ruling in writing not later than 14 days after the date of the conclusion of the hearing.
- 15.6. No person may drive a public transport vehicle into a public transport facility, or park at a public transport facility, or allow this to be done, if the vehicle's public transport facility permit has been suspended or withdrawn.

16. Public transport facility permit to be produced on demand

- 16.1. The holder of a public transport facility permit in terms of this By-law must maintain the public transport facility permit in a good and legible condition.
- 16.2. Any authorised official may call upon the driver of any public transport vehicle to stop and may demand from him or her to—
 - produce his or her public transport facility permit to the Municipality within 5 days of having been ordered to do so by an authorised official;
 - Supply his full name and address and also the name and address of the owner or operator of such vehicle.
 - No driver referred to in subsection (2) may, when called upon to do so by any authorised official:
 - o refuse to stop;
 - o refuse or fail to supply his or her full name and address;
 - refuse or fail to supply the correct name and address of the owner or operator of the vehicle in his or her charge;
 - refuse or fail to produce a public transport facility permit within the time period referred to in subsection (2); or
 - o give a false name or address.

17. Offences relating to discs

17.1. No person shall:

- Attach a disc to any vehicle other than the vehicle in respect of which the permit was issued; or
- Enter a public transport facility without a valid disc or without a disc properly displayed in terms of this By-law.

18. Prohibition on forging permits or discs

- 18.1. No person may forge, imitate, deface, mutilate, alter or make a mark upon, a public transport facility permit or disc.
- 18.2. No person may use or allow a vehicle to be used as a public transport vehicle at a public transport facility if the public transport facility permit of such public transport vehicle has been suspended or withdrawn, or has expired.
- 18.3. If an operating card has been suspended, cancelled or withdrawn by the relevant licensing authority, the public transport facility permit issued by the Municipality is automatically suspended, cancelled or withdrawn, as the case may be.

19. Return of public transport facility permits and discs

- 19.1. A public transport facility permit-holder must immediately return his or her permit to the Municipality when the permit expires or if the:
 - Municipality suspends or withdraws the permit;
 - permit-holder is refused permission to transfer the permit;
 - permit-holder ceases trading for a period of 25 or more days; or
 - permit-holder no longer wishes to operate a public transport vehicle from the relevant public transport facility.

20. CHAPTER 4 METERED TAXIS

20.1. Taxi meters and display of identification

No person may operate a metered taxi, or allow one to be operated, unless it is fitted with a taxi meter which:

- is in working order;
- complies with this By-law; and
- has been tested and sealed by the Municipal Traffic Officer.

20.2. Position of meter

The taxi meter must be:

- fitted on the inside of the taxi in such a position that the recorded fare is plainly visible at all times by a passenger occupying the rear seat; and
- illuminated after dark.

20. 3. Operation of meter

2.3.1. The taxi meter must be operated electronically or mechanically either solely from the gearbox or left front wheel of the metered taxi or from

another portion of the mechanism of the taxi that the Head of Department may approve.

20.3.2. The driver of a metered taxi must ensure that the taxi meter correctly indicates to the passenger the fare that may be charged by the driver in accordance with the tariff displayed on the taxi as contemplated in section 16.

20.4. Starting of meter

The driver of a metered taxi must-

- on arrival at the passenger's departure point, and not sooner, start the taxi meter in the "hired" position;
- on arrival at the passenger's destination, and not later, immediately stop the taxi meter from recording; and
- stop the taxi meter from recording for the duration of a stoppage if the stoppage is not caused by traffic congestion, or by the action of the passenger, or at the request of the passenger.

20.5. Meter seals to be kept intact

- The owner of a metered taxi must, at all times, ensure that the meter seal is kept intact and undamaged.
- If the seal or seals of a taxi meter are accidentally broken or damaged, the driver of the taxi must immediately, before the taxi is again used as a passenger-carrying vehicle, apply to the Metropolitan Police Service to replace or renew the seal or seals.

20.6. Meter tolerances

The tolerance allowed on a taxi meter when tested is as follows:

- road test: no tolerance in deficiency or over-registration is allowed, but if the vehicle"s tyres are obviously worn, a tolerance in deficiency of 10 meters per kilometre and a tolerance in excess of 50 meters per kilometre are allowed; and
- time test: a tolerance in deficiency of one second per minute and tolerance in excess of two seconds per minute are allowed.

20.7. Interference with meter prohibited

20.7.1. No person may:

- register anything other than the fare that is in accordance with the displayed tariff; destroy, break or tamper with the seal attached to a taxi meter; or
- adjust, interfere or tamper with a taxi meter or a connection of a taxi meter, any tyre or fitting of a taxi.
- 20.7.2. No driver or owner of a metered taxi may allow the taxi to be used as a passenger- carrying vehicle if the:
 - taxi meter attached to it does not register the true fare; or

- tyres fitted to the metered taxi are not the same size as those which were on the vehicle when the taxi meter was tested and sealed.
- 20.7.3. The driver or owner of a metered taxi must:
 - ensure that the taxi is fitted with a speedometer and an odometer, both
 of which are in good and proper working order, and that the odometer,
 reflects the true distance travelled;
 - not operate or allow the metered taxi to be operated unless the odometer and speedometer fitted to it works properly.

20.8. Testing of taxi meters

20.8.1. An authorised official may by written notice instruct the owner or driver of a metered taxi to present the taxi concerned to the Metropolitan Police Service for the examination and testing of the taxi meter at a time and place specified in the notice.

20.9. Charge for testing meters

The prescribed fees must be paid to the Municipality for every taxi meter tested by the Municipal Police Service.

20.10. Meters may be condemned

If a taxi meter attached to a metered taxi is found not to be in order and not working satisfactorily, the Municipality may condemn the taxi meter and remove the seal.

No person may use a condemned taxi meter in a metered taxi until the taxi meter has been retested, approved and sealed by an examiner of vehicles.

21. Taxi signs for metered taxis

- A metered taxi that is operated within the area of jurisdiction of the Municipality must be fitted with a suitable illuminated roof sign in accordance with the Municipality's requirements.
- The illuminated roof sign must be properly maintained at all times.

22. CHAPTER 5 BEHAVIOUR OF DRIVERS, CONDUCTORS & PASSENGERS

22.1. Preventing engagement of a public transport vehicle

No person at a public transport facility may, by using force, intimidation, threat or by any other means, prevent or try to prevent:

- any person from using a public transport vehicle of his or her choice; or
- the driver of a public transport vehicle from taking on passengers.

No. 1926 **81**

22. Conveying dangerous/offensive articles in public transport vehicles

- A driver of a public transport vehicle may not carry on his or her person or in the vehicle any dangerous or offensive articles.
- A person who is in charge of a public transport vehicle may not knowingly convey a person or thing, or allow that person or thing to be conveyed, if that person or thing is not permitted to be conveyed in terms of an existing law.

23. Boarding and disembarking of public transport vehicles

No person may, at a public transport facility:

- board a public transport vehicle until all persons desiring to disembark from such vehicle have done so;
- insist on boarding a public transport vehicle where the number of passengers would be in excess of the total number of passengers which it is authorised to carry; or (c) get off or get on to, or attempt to get off or get on, a public transport vehicle whilst the vehicle is moving.

24. Queues by passengers at public transport facilities

The Municipality may, at a public transport facility, erect:

- queue signs or notice boards indicating the location and the manner in which persons waiting to enter a public transport vehicle must stop and form a queue; and (b) rails or lines marked on the surface of the area to be demarcated for the purpose of queuing.
- All passengers intending to enter any public transport vehicle at a public transport facility must queue from the point at which it is indicated that such public transport vehicle will leave.
- Where no queue sign has been erected, passengers waiting to enter a public transport vehicle at a public transport facility must form themselves into a single file queue when required to so by a marshal, a conductor or an authorised official of the Municipality.
- A passenger may only enter a public transport vehicle at a public transport facility when he or she gets to the front of the queue.

25. Identification of conductors

Every conductor must, while on duty wear a reflective bib or jacket & display an identification card.

26. Payment of fares

A passenger boarding a public transport vehicle at a public transport facility must pay the determined fare for the journey on request.

27. Break downs

- If a public transport vehicle at a public transport facility becomes defective or, for any reason whatsoever, is unable to proceed, the passengers must, at the request of the driver, disembark from the defective vehicles.
- If the passengers have already paid their fares, they are entitled at their option to:
 - \circ a refund in the amount of their fares; or

 be allowed to travel with the next available public transport vehicle for the remainder of the distance, at the cost of the owner of the defective public transport vehicle.

28. Animals

No passenger may enter a public transport vehicle at a public transport facility with any animal other than a guide dog assisting a blind person.

29. Actions prohibited on a public transport vehicle

29.1. The following actions are prohibited on a public transport vehicle:

- smoking, playing offensive or excessively loud music and using obscene or offensive language;
- committing an offensive act;
- interfering with the comfort of any passenger;
- damaging anything and interfering with the equipment of the public transport vehicle in any way;
- forcibly causing the driver to deviate from his route; (h) endangering the life of another person;
- interfering with the actions of the driver; and
- displaying dangerous weapons in contravention of the Dangerous Weapons Act No. 15 of 2013.
- 29.2. A person who causes a disturbance or behaves in a riotous or indecent manner at a public transport facility commits an offence in terms of this Bylaw and may be removed from a queue or the vicinity of a public transport facility by any authorised official of the Municipality.

29.3. Property left in public transport vehicles

The driver of a passenger-carrying vehicle must examine the vehicle after a trip, and if a passenger has left behind any property in the vehicle at a public transport facility, the driver must:

- deliver that property to the person who left it behind; or
- if he or she is unable to deliver that property to the person who left it behind, take the property, as soon as possible, to the rank office, the ticket office or the nearest police station and deposit it with the officer on duty and obtain a receipt for it.

30. CHAPTER 6 TUK-TUKS AND OTHER NOVELTY VEHICLES

- 30.1. Licensing and operating of tuk-tuks and other novelty vehicles within the Municipality
- 30.2. For the purposes of this chapter, an "**operating license**" means an operating license issued the Provincial Regulatory Entity.
- 30.3. A person may not operate a tuk-tuk or other novelty vehicle unless permission has been granted by the Municipality and a license has been issued by the Provincial Regulatory Entity.
- 3.4. An operating license issued by Provincial Regulatory Entity must stipulate:

- the area
- route, or
- road network,

in which the tuk-tuk or novelty vehicle may operate.

30.5. The granting of an operating license may be subject to terms and conditions imposed by the Municipality.

31. CHAPTER 7: ENFORCEMENT

31.1. Enforcement of right of entry

- Authorised official may, in enforcing the provisions of this Chapter, at any reasonable time and without prior notice enter a public transport facility to inspect the facility and make enquiries from a person connected with the facility.
- A person who interferes with an officer in the exercise of his or her power as contemplated in subsection (1) commits an offence.

31.2. Lawful instructions

• Failure to comply with a lawful request of an authorised official will be regarded as a contravention of this By-law.

31.3. Vicarious liability

- When an employee or agent of a permit holder contravenes a provision of this By-law or the provisions of any public transport facility permit, the employer shall be deemed to have personally committed such contravention unless the employer satisfies the court that he or she took reasonable steps to prevent such contravention.
- The fact that the employer issued instructions to the employee or agent, prohibiting such contravention, shall not in itself constitute sufficient proof of such reasonable steps.

31.4. Offences

- Any person who contravenes any provision of this By-law;
- contravenes any condition on which a permit has been issued to him or her
- fails to comply with any lawful instruction given in terms of this By-law;
- threatens, resists, interferes with or obstructs any officer or any employee of the Municipality in the performance of official duties or functions in terms of or under this by-law; or
- deliberately furnishes false or misleading information to an officer or an employee of the Municipality,

is guilty of an offence.

31.5. Penalties

• Any person who is convicted of an offence under this By-law shall be liable to a fine of an amount not exceeding R5 000 or to imprisonment for a period not exceeding 12 months, or to both such fine and imprisonment.

 In the case of a continuing offence, an additional fine of an amount not exceeding R500 or imprisonment for a period not exceeding 10 days, or both such fine and imprisonment, for each day on which such offence continues, will be imposed.

32. Exemption

• The Municipality may, from time to time, on such conditions as it may determine, grant exemptions from the provisions of this By-law.

33. CHAPTER 8 MISCELLANEOUS PROVISIONS

33.1. Delegations

Subject to the Constitution and applicable national and provincial laws, any:

- power, excluding a power referred to in section 160(2) of the Constitution, function or duty conferred, in terms of this By-law, upon the council, or on any of the Municipality's other political structures, political office bearers, councillors or staff members, may be delegated or sub-delegated by such political structure, political office bearer, councillor, or staff member, to an entity within, or a staff member employed by, the Municipality.
- The delegation in terms of subsection (1) must be effected in accordance with the system of delegation adopted by the council in accordance with section 59(1) of the Local Government: Municipal Systems Act, 2000 (Act No.32 of 2000), subject to the criteria set out in section 59(2) of said Act.
- Any delegation contemplated in this section must be recorded in the Register of Delegations, which must contain information on the:
 - o entity or person issuing the delegation or sub-delegation;
 - o recipient of the delegation or sub-delegation; and
 - o conditions attached to the delegation or sub-delegation.

34. Appeals

- A person whose rights are affected by a decision taken by an authorised official in terms of this By-law may appeal against that decision in terms of the Appeals provision contained in the Local Government: Municipal Systems Act, 2000 (Act No. 32 of 2000) by giving written notice of the appeal and reasons to the municipal manager within 21 days of the date of the notification of the decision.
- The municipal manager must promptly submit the appeal to the appropriate appeal authority.
- The appeal authority must commence with an appeal within six weeks and decide the appeal within a reasonable period.
- The appeal authority must confirm, vary or revoke the decision, but no such variation or revocation of a decision may detract from any rights which may have accrued as a result of the decision.
- The appeal authority must furnish written reasons for its decision on all appeal matters. All appeals lodged are done so in terms of the Local Government: Municipal Systems, 2000 (Act No. 32 of 2000) and not in terms of this By-law.

35. Short title and commencement

This By-law is called the Public Transport By-law, 2017 and takes effect on the date on which it is published in the *Provincial Gazette* or as otherwise indicated in the notice thereof.



BYLAWS RELATING TO THE CONTROL OF RECREATIONAL FACILITIES

1 ST DRAFT DATE	
2 ND DRAFT DATE	
ADOPTION BY COUNCIL	
PROMULGATION DATE	

The Municipal Council for 237 has a draft of the following bylaws in terms of section 156(2) of the Constitution of the Republic of South Africa (Act No. 108 of 1996) read with section 31(2) of the Local Government: Municipal Structures Act, 1998 (Act No. 117 of 1998) to come into effect on the date of publication hereof in the Provincial Gazette.

Municipal Manager

INKOSI LANGALIBALELE LOCAL MUNICIPALITY

BY-LAWS RELATING TO THE CONTROL OF RECREATIONAL FACILITIES

Definitions

1. In these Bylaws unless the context otherwise indicates –

"area" means the area under the jurisdiction of the KZN Municipality;

"camp" or "camping" means the erection or use of temporary structures intended for temporary human occupation for dwelling or sleeping purposes and includes the erection or use of tents intended for such purposes, or the use of a vehicle for habitation and sleeping purposes whether such vehicle is designed or adapted for such purposes or not, but excludes the parking or use of caravans and mobile homes;

"camper's permit" shall mean a permit, approved by the Council, enabling a person, or party of persons, to camp upon any property, other than a licensed tent camp, for a period of 30 days or less in any consecutive period of six months;

"caravan park" means an area of land provided with adequate ablution and sanitary facilities with or without a communal kitchen, constructed with permanent materials arranged for the accommodation of caravans which are used primarily as holiday units and provided also with permanent water points, approved refuse receptacles and containing within the curtilage a sufficient open space for recreational purposes, and may also include one dwelling unit for the caretaker or manager's use;

"caravanner's permit" shall mean a permit, approved by the Council, enabling a person or party of persons, to use a caravan on any property, other than a licensed caravan park, for a period of 30 days or less in any consecutive period of three months;

"caravan" means any vehicle or similar portable or movable or towable structure having no foundation other than wheels or jacks and so designed or constructed as to permit human occupation for dwelling or sleeping purposes, and includes, without limiting the definition, a trailer;

"Council" means the KZN Municipality or its successors in title, and includes the council of that municipality or its Executive Committee or any other body acting by virtue of any power delegated to it in terms of legislation, as well as any officer to whom the Executive Committee has delegated any powers and duties with regard to these bylaws;

"Municipal Manager" means the person from time to time holding the said appointment or acting in such capacity or any employee of the Council duly authorized to act on his behalf;

"recreational facilities" for the purposes of these bylaws means a caravan park, tent camp or picnic place;

"stand" means the area allotted to any caravanner or camping ;

"tent camp" means any area of land designed, laid out, used or intended for the accommodation thereon of two or more tents affixed to the soil or to trailers designed for that purpose for the accommodation of persons for holiday purposes;

Permission required for all Recreational Facilities

- 2.1 No person or party of persons shall camp anywhere within the area, except by virtue of a permit issued under Bylaw 3 or in a tent camp approved in terms of these Bylaws.
- **2.2** a) No person shall camp in a licensed caravan park; provided, however, that a person may with the permission of the Council and the licensee camp in a licensed caravan park if the camping equipment to be used is of a standard or type approved of by the licensee and the Council; provided further that camping shall only be allowed on stands specifically set aside in accordance with the requirement set out in Bylaw 7 or where no provision has been so made for separate camping stands, on the stands demarcated for use by caravans. In no case shall camping be allowed in the open spaces which are required for the purposes of a licensed caravan park in terms of Bylaw 8.
 - **b)** In allowing camping in a licensed caravan park in accordance with this bylaw it shall be the duty of the licensee and the Council to ensure that existing ablution and sanitation facilities are sufficient for the purposes of accommodating such campers.

Application and Fee for Camper's or Caravanner's Permit

- **3.1** Any person or party of persons desirous of camping or using a caravan anywhere in the area upon ground other than an approved tent camp or caravan park shall submit to the Municipal Manager an application in writing on Form A of these Bylaws, which application shall be accompanied by the fee prescribed in the Council's Tariff of Charges.
- **3.2** The Municipal Manger shall issue such permit if he/she is satisfied that there are available for the use of campers or caravanners either on the ground in question or adjoining premises, sufficient suitable sanitary accommodation and refuse disposal facilities; and that such camping or use of a caravan is not likely to give rise to a nuisance or danger to health or to be a source of annoyance to the neighborhood.
- **3.3** No permit shall be granted for a period in excess of 21 days in any unbroken period of six months.
- **3.4** A maximum of 4 persons permitted per site.
- **3.5** Maximum stay will be 3 months

Caravan Park /Camping Grounds: Minimum Requirements

4.1 The following shall be the minimum requirements subject to which a tent camp may be established, and shall, if licensed, be conducted and maintained:-

- a) Stands shall be provided in a proportion of not more than 50 stands per usable hectare, inclusive of paths, ablution areas, amenity buildings and structures, car parks, and the like, but exclusive of land set aside in terms of paragraph (c) hereof, and the stands shall be so arranged that no buildings, structures or tents erected or placed in any tent camp shall be within 4m of the boundaries of the tent camp.
- b) (i) No stand allocated to any camper and his party shall be of lesser area than 120m² and its minimum width 10m.
 - (ii) No single stand shall be occupied by more than four persons.
- b) No buildings, structures, tents or caravans erected or placed in any tent camp shall be within 10m of any dwelling house or residential building. Should there be a dwelling-house or residential building on the property, such dwelling-house or residential building shall be built on a stand measuring a minimum of 550m² which has been set aside exclusively for such dwelling-house or residential building and on which no person shall camp.
- e) One permanent water point providing a sufficient supply of potable water shall be provided in a convenient position.
- f) There shall be provided a water supply which, after passing through the reticulation system -
 - (i) supplies water which in the opinion of the Council is fit for human consumption.
- **g)** The water supply and reticulation system shall be approved by the Council as complying with the requirements of paragraph (f).
- **h)** (i) Separate sanitary conveniences shall be provided for the different sexes.
 - (ii) Such sanitary conveniences shall be provided in accordance with the requirements of the National Building Regulations;
 - (iv) Every sanitary block or portion thereof provided for the separate sexes in terms of subparagraph (i) shall include at least one wash-hand basin.
- i) Separate showers or bathrooms as well as wash-hand basins, properly screened from the public view shall be provided for the different sexes.
- **j)** A working hot water system shall be provided and kept working whenever there are occupants in the tent camp.
- k)
- (a) two deep laundry sinks fitted with hot and cold water and a drain board and connected to the drainage system in accordance with the Council's bylaws;
- (ii) a suitably screened drying yard provided with clothes lines adequate for the number of tents served.

- I) Refuse bins shall be provided in a convenient position.
- **n)** Suitable fire-fighting appliances as may be approved by the Council shall be placed at convenient points throughout the ground.
- Roadways and paths and also all latrines and buildings containing public or communal toilets or showers and washing points shall be adequately lighted for traffic and safety purposes between sunset and sunrise.
- p) Any cooking within the caravan park shall be conducted in a clean and sanitary manner so as not to give rise to excessive smoke or other nuisance or danger to health, and all cooking places, utensils, crockery and the like, provided by the licensee shall at all times be maintained in a clean condition. For this purpose adequate sinks of materials and pattern approved by the Council with hot water laid on, shall be provided.
- **q)** The tent camp shall be properly and attractively laid out and landscaped and it shall be a condition of approval that the design shall be approved by the Council and thereafter adhered to by the licensee.
- r) The position and details of access to the tent camp shall be subject to approval by the Council in respect of a local road, or the relevant Provincial Roads Department in respect of any District, Main or Provincial Road and access shall be had only in the positions and manner so approved.
- s) Where no nightwatchman or security guard is provided, a security fence, as approved by Council, shall be provided to enclose the whole area of every tent camp.
- t) A tent camp supervisor appointed by the licensee shall be in attendance whenever there are occupants in the tent camp.
- **u)** Only tents, which are in a good state of repair and of good external appearance, shall be permitted in any tent camp.
- v) It shall be the duty of the licensee or other person responsible for the conduct of the tent camp to refuse accommodation to any users of an unsightly tent.

Issue of Licences

10.1 Upon the completion to the satisfaction of the Council of the buildings or structures and other amenities in accordance with the conditions subject to which the establishment of the tent camp, caravan park or picnic place on the land has been approved, the Municipal Manager shall issue to the applicant, upon payment of the fee as prescribed in the councils tariff of charges, an authorization in the form of a licence to these bylaws approving the tent camp, caravan park in accordance with the conditions of such licence and the provisions of these Bylaws.

No. 1926 **91**

Duties of Licensee of Tent Camp, Caravan Park

e)

- **11.1** In a duly licensed tent camp, caravan park ,the following provisions shall apply :
 - a) All activities therein shall be carried out in a clean and tidy manner so as not to cause any annoyance to the inhabitants of or depreciate the value of neighbouring properties or give rise to any danger to health.
 - **b)** All buildings, drains, roads, water and sanitary fitments and other necessary amenities provided therein shall at all times be maintained in a clean, efficient and sanitary condition.
 - c) No vagrant or disorderly person shall loiter or harbour therein.
 - d) No more than the maximum number of persons, caravans permitted in terms of the licensee's licence shall be accommodated therein at any one time.
 - No person shall camp or keep or be permitted to camp or keep a caravan in the same tent camp or caravan park, as the case may be, for a continuous period exceeding thirty (30) days.
 - (aa) no other permanent or temporary structure shall be permitted on such stands other than any fabric side tent or any porch or verandah which is affixed to the caravan, all of whose siting, design, appearance and materials of construction are to the satisfaction of the Council;
 - (bb) such permanently sited caravans and additional structures as may be permitted by the Council in terms of provision (aa) above, together with the stand upon which they are sited are to be maintained in a clean and tidy condition;
 - (b) permit the provision of a holding area in any caravan park for the storage of unoccupied caravans whose owners or occupiers have, in compliance with sub-paragraph (i), been obliged to vacate the park. Such holding area shall be maintained in a clean and tidy condition and caravans stored therein shall be parked in such a manner as to allow free passage between caravans for the purpose of periodic maintenance and for emergency(fire fighting) vehicles
 - f) No tent camp stand, caravan park stand shall encroach upon any roadway provided for access purposes or upon any area subject to any building line restriction, or within 2m of any public or communal convenience, shower or bathroom or septic tank, and no person shall camp or be permitted to camp within the ground except upon a properly allocated camping stand.
 - **g)** No caravan, tent or structure of any kind shall be located closer than 1m from the boundary of the stand upon which it is accommodated.

- **h)** Every tent camp, caravan park and picnic place shall have direct access to a roadway.
- i) No dogs or other domestic animals shall run at large within the tent camp, caravan park , and the licensee may restrict or prohibit such animals.
- j) No poultry shall be kept within the tent camp, caravan park or picnic place.
- **k)** No washing shall be done or clothing hung out to dry except in places specially provided for this purpose.
- **11.2** The licensee or some competent person appointed by him, shall at all times be in charge of the tent camp, caravan park and shall keep such records as the Council may deem necessary to ensure that camping therein is conducted in a proper and sanitary manner and that the requirements of these Bylaws are being duly observed.
- **11.3** The licensee shall ensure that policemen or watchmen are provided during any holiday season, as defined by the licensee and displayed prominently in the reception office, for the protection of property and to keep out loiterers unless he can show just cause as to why he should not have to comply herewith, in writing, to the satisfaction of the Council; provided that the licensee shall not be held responsible for the loss of any property belonging to a camper, caravanner or picnicker.

Recreational Facilities Subject to Inspection

12. Officials of the Council may enter the tent camp, caravan park at all reasonable times for the purpose of ensuring that the conditions of the license and provisions of these Bylaws are being complied with.

Cancellation of License

13. In the event of any of the requirements of these Bylaws or of any other condition of the license not being complied with, the Municipal Manager shall, without prejudice to the Council's right to prosecute for a breach of these Bylaws give not less than seven days written notice to the owner to remedy the breach complained of. Should the owner fail to comply with such notice, the Council may revoke and cancel the license issued under Bylaw 10 hereof.

Condition Applicable to Every License

14. It shall be a condition of every license issued in terms of Bylaw 10 that at any time, being not earlier than five years after the granting of a license in terms of Bylaw 10, should the Council be of opinion that the continued existence of such recreational facility has become unsightly, objectionable, or a source of annoyance to the inhabitants of or is depreciating the value of surrounding properties, it may, after giving one year's notice to the owner of its intention to do so, prohibit the further use of the ground for the purpose of such recreational facility, from a date to be specified in such notice, from which date the license issued in terms of Bylaw 10 shall lapse and be of no effect; provided that the Council may upon appeal to it, stay the execution of a decision taken under this bylaw for such period as it may consider necessary to enable the owner to make such alterations or changes to

the recreational facility as the Council may consider necessary to remove the need for prohibition.

Failure to Comply with Bylaws an Offence

16. Any person who contravenes or fails to comply with any provision of these Bylaws whether or not such contravention or failure is elsewhere in these Bylaws declared to be an offence, shall be guilty of an offence.

PROVINCIAL NOTICE 10 OF 2018

KWAZULU-NATAL NATURE CONSERVATION BOARD

NATIONAL ENVIRONMENTAL MANAGEMENT: PROTECTED AREAS, 2003 (ACT NO. 57 OF 2003)

RE-DECLARATION OF THE UKHAHLAMBA DRAKENSBERG PARK WORLD HERITAGE SITE AS A NATURE RESERVE IN TERMS OF THE NATIONAL ENVIRONMENTAL MANAGEMENT: PROTECTED AREAS ACT, 2003 (ACT NO. 57 OF 2003);

Notice is hereby given by KwaZulu-Natal Nature Conservation Service (trading as Ezemvelo KZN Wildlife), in terms of section 33(1) of the NEM: National Environmental Management: Protected Areas Act 57 of 2003 (NEM: PAA), of the intention to re-declare the uKhahlamba Drakensberg Park World Heritage Site (UDPWHS) as a 'nature reserve'. The purpose of such declaration is to make essential provisions of the NEM: PAA applicable to the UDPWHS. The declaration of the UDP as a World Heritage Site is provided in Government Gazette No. 1199 of 18 December 2017.

The public is hereby invited to submit written representation on or objections to the proposed re-declaration within 60 days of this notice. Submissions must be lodged with the Chief Executive Officer: Ezemvelo KZN Wildlife and for the attention of Mr A Blackmore, P.O. Box 13053, Cascades 3202, emailed to andy.blackmore@kznwidlife.com or faxed to 033 845-1499.

Mr Bhekisisa Khoza Acting CEO – Ezemvelo KZN Wildlife

	transport Department: Transport Province of KwaZulu-Natal		GAZETTE LGKZNG74-2018-JAN REGION: ALL		
1)	Application Number: APP0093434	2)	Gazette Number: LGKZNG74-2018-JAN		
3)	Applicant: NM DLAMINI ID NO. 6407010662089 Association: BHUKHANANA TAXI ASSOCIATION	4)	Applicant Address: P O BOX 8212 EMPANGENI RAIL 3880		
5)	Existing Licence Holder: GJ MDLULI ID NO. 6008245362089	6)	Existing Licence Holder Address: PO BOX 8212 EMPANGENI RAIL 3880		
7)	Type of application: DECEASED TRANSFER AND NEW OPERATING LICENCE	8)	Operating Licence Number: LKNKZN0129085		
9)	Vehicle Type: MINIBUS	10)	1 X 15 (SEATED) + 0 (STANDING)		
11)	Region: UTHUNGULU				
12.1	 Start at Mancence P235 turn left at Esihlahleni the follow the circle which takes you back to P253, then you turn right at Luwanda and take a u- turn right at Kheyizana stop and go back to P253 ten turn left to D312 which is also a circle and come back to P253. From P253 then turn left to join up R34 where they only drop off. There is no loading drop Qalakabusha, then straight along R34 road, turn left into Biyela, off load and turn right at Burne Street right down to Maxwell, then turn left to R34 right down to Old Main Road, to Inyanga Motors turn right and proceed to Tanner Road, then Gans Motors Spares, turn left to Zulment Centre they drop-off, not loading and turn back to Empangeni A - Rank offload and back same route. In terms of O235 the road, its where they pick and drop at all stops as well Luwamba, Esihlahleni, Emondini, Kwamajomela etc, and at D312 of which all of this is a gravel road. 				

			transport Department: Transport Province of KwaZulu-Natal			GAZETTE LGKZNG74-2018-JAN REGION: ALL
1)	Appl	ication N	lumber: APP0093440	2)	Gazette Number: LGk	(ZNG74-2018-JAN
3)	ID N	O. 630713	N KHANYILE 35850082 ESIKHAWINI TAXI ASSOCIATION	4)	Applicant Address: PO. BOX 8515 ESIKHAWINI 3887	
5)			nce Holder: NOT APPLICABLE PPLICABLE	6)	Existing Licence Hold NOT APPLICABLE	der Address:
7)	Туре	e of appli	cation: NEW OPERATING LICENCE	8)	Operating Licence Nu	umber: LKNKZN0125575
9)	Vehi	cle Type	MINIBUS	10)	1 X 15 (SEATED) + 0 ((STANDING)
11)	Regi	on: UTH	JNGULU			
12.1		OUTE 1. SIKHAW	NI TO RICHARDSBAY			
	Depart Esikhawini Taxi Rank, turn left into Mthomboni Road, right into Mdlebe Mpuma (east), into Meloni (P106) carry straight down the B10 (P106), past Madlankala, turn right into R34 (John Ross Parkway), turn left West Central Arterial carry straight into Bullion Boulevard, then turn left into Taxi City Rank Richardsbay, return along the same route					
12.2	 ROUTE 2. ESIKHAWINI TO RICHARDSBAY via Alton Depart Esikhawini Rank, left into Mthomboni Road, right into Mdlebe Mpuma (east), into Meloni (P106), carry straight down the B10 (P106), past Madlankala, turn right into R34 (John Ross Parkway), turn right into Alumina Allee, 100 metres away from the road, off loading at bus stop (Maringini), return back straight across Alumina Allee, off loading at Amalgamated, Engine Garage, Ikhwezi deport Bell, Shell Garage, ZCBF, Dollar Drive, turn right and left into Bullion Boulevard and turn left into Taxi Rank Richardsbay, and return along the same route 				y), turn right into Alumina traight across Alumina ZCBF, Dollar Drive, turn	
12.3	 ROUTE 3. ESIKHAWINI TO EMPANGENI RAIL Depart Esikhawini Rank, turn left into Mthomboni Road, carry straight into D1567, turn right into N2 (freeway), tur left into R34 (John Ross Parkway), straight into Tanner Road, off loading at Kentucky, Post Office, Emric Motors and turn left into B Rank, off loading then turn into Main Road, turn left and right Grantham Highway, back into R34, turn right into Maxwell Street, then left into Lot 63 Taxi Rank, turn right into N2 (Ngoya x Roads) straight to Empangni Circle, left into Tanner Road, then right into B-Rank, turn right into Tanner Road, turn left into R34, right into Maxwell Street, left into Lot 63, taxi rank Empangeni and return along the same route 				Post Office, Emric Motors nam Highway, back into goya x Roads) straight to oad, turn left into R34, right	
12.4	ROUTE 4. ESIKHAWINI TO EMPANGENI LOT 63 Depart Esikhawini Rank, turn left into Mthomboni Road, straight into D1567, turn right into N2, left into R34 (John Ross Parkway), straight into Main Road, off loading at Speedy, turn left into President Swart Avenue, off loading at Central Park, Total Garage, turn right into Maxwell Street, then left into Lot 63 Taxi Rank Empangeni and return along the same route					
12.5					106), past Madlankala, turn	

	transport Department: Transport	GAZETTE LGKZNG74-2018-JAN
	Province of KwaZulu-Natal	REGION: ALL
12.6	ROUTE 6. ESIKHAWINI (PORT DUNFORD) TO EMPANGENI Depart Esikhawini Rank to Port Dunford, along D537 to kwaMoli tea room D1597, straight to Masongo X Roads, turn left into Mdlebe Mpuma, right ir the B10 (P106), past Madlankal, turn left into R34 (John Ross Parkway), tr Kentucky, Post Office, Emric Motors, left into B-Rank, back into Main Road turn right into Maxwell Street, then left into Lot 63 Taxi Rank Empangni, ar	nto Meloni (P106), carry straight down urn left into Tanner Road, offloading at d, left and right into Grantam Highway,
12.7	ROUTE 7. ESIKHAWINI TO DURBAN Depart Esikhawini Rank, carry straight into D1567, turn left into N2 Freewa Argyle Road, turn left into Umgeni Road, turn right into Leopold Street, off to Market Street, off loading at Berea New Market Durban, return along the	loading at Durban Station, carry straight
12.8	ROUTE 00 CONDITIONS:	
	1.PASSENGERS MAY BE PICKED UP AND/OR SET DOWN ONLY AT D TAXI RANK OR TAXI STOP, WHICH SHALL EXCLUDE BUS STOPS.	DESIGNATED
	2.ENTRY OR RANKING ON PRIVATE PROPERTY IS NOT PERMITTED WRITTEN PERMISSION OF THE LANDLORD, A COPY OF WHICH MU SUPPLIED TO THE BOARD.	
	3.WITHOUT HAVING ENTERED INTO AN AGREEMENT WITH OTHER ON A COMMON ROUTE, AS CONTEMPLATED BY SECTION 88(2)(B) 22 OF 2000, THE PICKING UP OR SETTING DOWN OF PASSENGERS SUCH ROUTE IS NOT PERMITTED. A COPY OF SUCH AGREEMENT SUPPLIED TO THE BOARD.	OF ACT S ON
	4.AT RANKS, WHETHER ON – STREET OR OFF – STREET, ONLY THE THAT CAN BE ACCOMODATED IN THE DEMARCATED AREA MAY O RANK, EXCESS VEHICLES MUST HOLD ELSEWHERE AT DESIGNAT HOLDING AREAS.	CCUPY THE
	5.RANK PERMITS OR LETTERS OF AUTHORITY MUST BE PRODUCE RESPECT OF ALL RANKS IN MUNICIPAL AREAS, IN PARTICULAR M TOWNS AND CITIES AND IN PARTICULAR INTER-PROVINCIAL DESTINATIONS.	
	6.THE ALLOCATION OF ANY ROUTE OR PORTION OF A ROUTE IS SU TO THE CONDITION THAT IT HAS BEEN APPROVED AND ALLOCAT GOOD FAITH AND THAT SUCH ROUTE WILL BE INVALID SHOULD IT TRANSPIRE THAT THE ROUTE OR PORTION THEREOF WILL, OR HA CAUSED CONFLICT DUE TO IT HAVING BEEN APPROVED BASED OF INCORRECT OR FALSE INFORMATION SUPPLIED TO THE BOARD OF RESULT OF AN ERROR. IN SUCH INSTANCE THE OPERATING LICE MUST BE RETURNED TO THE BOARD FOR CORRECTION.	ED IN T AS DN DR AS A
	7.THE VEHICLE MUST BE COVERED BY MOTOR VEHICLE INSURANCE	CE AS WELL

	transport Department: Transport Province of KwaZulu-Natal		GAZETTE LGKZNG74-2018-JAN REGION: ALL
1)	Application Number: APP0093451	2)	Gazette Number: LGKZNG74-2018-JAN
3)	Applicant: SF MHLONGO ID NO. 8411281304080 Association: NONGOMA TAXI ASSOCIATION	4)	Applicant Address: P O BOX 1851 NONGOMA 3950
5)	Existing Licence Holder: SE MHLONGO ID NO. 2903060305086	6)	Existing Licence Holder Address: P.O. BOX 1851 NONGOMA
7)	Type of application: DECEASED TRANSFER AND NEW OPERATING LICENCE	8)	3950 Operating Licence Number: LGKZN0803000317
9)	Vehicle Type: MINIBUS	10)	1 X 12 (SEATED) + 0 (STANDING)
11)	Region: ZULULAND		
12.1	FROM NONGOMA TAXI RANK, TURN LEFT INTO R61 ONLY), AND TURN LEFT INTO R69, AND CROSS OV AND BLOOD RIVIER T-JUNCTION TURN RIGHT INTO CAN BE MADE ONLY). PROCEED ALONG R34 AND F AND PROCEED TO NEWCASTLE, INTO NEWCASTLE THE FORWARD ROUTE IN REVERSE.	ER TO) R34 F PASS (R33 ALONG VRYHEID. PROCEED ALONG R33 PROCEED ALONG R34 TO UTRECHT (DROP DSIZWENI AND MADADENI (NO DROP ONLY)
12.2	FROM NONGOMA TAXI RANK, TURN LEFT INTO R61 BE MADE ONLY), PROCEED ALONG R618 AND TURI TAXI RANK. OFFLOAD, LOAD AND RETURN ALONG	N LEF	INTO R69, PROCEED ALONG TO VRYHEID
12.3	FROM NONGOMA APPROVED TAXI RANK, TURN LE ALONG R618 INTO R69. PROCEED ALONG R69 AND BLOOD RIVIER T JUNCTION TURN RIGHT INTO R34 UP OR DROP WILL BE MADE). AT NEWCASTLE TUR VOLKRUST (REFRESHMENT POINT) (NO PICK UP P STANDERTON, HEIDELBERG AND BALFOUR (DROP INTO N3 SUBWAY AND TURN RIGHT INTO N3. PROC BOKSBURG, VOSLOORUS (NO PICK OR DROP) AND TURN LEFT INTO RISSIK STREET, INTO WOLMARAN AND TURN LEFT INTO AN APPROVED TAXI RANK. C FORWARD ROUTE IN REVERSE.) PASS , AND N RIG ICK), T P CAN CEED / D TURM NS STF	VRYHEID AND CROSS OVER INTO R33; AT PASS UTRECHT AND NEWCASTLE (NO PICK HT INTO N11. PROCEED ALONG N11 TO URN LEFT INTO R23 AND PROCEED TO BE MADE, NO PICKS UPS), AND PROCEED ALONG N3 TO JOHANNESBURG, AND PASS I LEFT INTO M2. PROCEED ALONG M2 AND REET, TURN RIGHT INTO WANDERERS STREET

			transport Department: Transport Province of KwaZulu-Natal		GAZETTE LGKZNG74-2018-JAN REGION: ALL
1)	Ар	plication N	lumber: APP0094951	2)	Gazette Number: LGKZNG74-2018-JAN
3)	ĪD	plicant: BF NO. 60061 sociation:		4)	Applicant Address: P O BOX 199 HOWICK KWA ZULU NATAL 3290
5)			nce Holder: NOT APPLICABLE APPLICABLE	6)	Existing Licence Holder Address: NOT APPLICABLE
7)	Ту	pe of appli	cation: NEW OPERATING LICENCE	8)	Operating Licence Number: LGKZN0403001000
9)	Ve	hicle Type	: MINIBUS	10)	1 X 15 (SEATED) + 0 (STANDING)
		-	SUNGUNDLOVU		
12.1			IMELENI TAXI RANK TO POINT WITHIN TH DOWN OF PASSENGERS EN ROUTE.	IE PRO	OVINCE OF KZN ONLY. NO PICKING UP OR
12.2	12.2 FROM APPROVED TAXI RANK IN HOWICK, SOMME STREET TURN RIGHT INTO HARVARD STREET, TURN RIGHT INTO R103 MAIN STREET AND THEN PASS THE FOLLOWING LOCATIONS SARMCOL, MIDLANDS HOSPITAL (ENKAMBINI), GREENFIELD, ESOKENI AND THEN PROCEED INTO ZEEDERBERG ROAD, TURN RIGHT AT TRAFFIC LIGHTS AT MERRIVALE SHELL SERVICE STATION, TURN RIGHT INTO R617 BOSTON ROAD AND THEN PASS SATAN STORES, TUMBLE ROAD, EMAKANINI, N.P.B. AND THEN TURN RIGHT INTO MANDELA HIGHWAY, TURN RIGHT INTO TAMBO ROAD, TURN LEFT INTO CHRIS HANI HIGHWAY THEN TURN LEFT INTO MHLONGO ROAD AT ST. ANNE TRANSITS TAXI RANK, TURN RIGHT INTO MANDELA HIGHWAY THEN PASS MPOPHOMENI TAXI RANK PROCEED ALONG THE SAME ROAD TILL PASS TRANSITS TAXI RANK AT ANGLICAN CHURCH THEN PROCEED TO EBUMNANDINI, MPOPHOMENI CEMENTARY AND WARD 8 (EMASHINGENI).			DLLOWING LOCATIONS SARMCOL, MIDLANDS IEN PROCEED INTO ZEEDERBERG ROAD, SERVICE STATION, TURN RIGHT INTO R617 LE ROAD, EMAKANINI, N.P.B. AND THEN TURN MBO ROAD, TURN LEFT INTO CHRIS HANI T. ANNE TRANSITS TAXI RANK, TURN RIGHT XI RANK PROCEED ALONG THE SAME ROAD THEN PROCEED TO EBUMNANDINI,	
FROM WARD 8 (EMASHINGENI), MPOPHOMENI CEMENTARY AND EBUMNANDINI OPERATE ALON MANDELA HIGHWAY TILL PASS MPOPHOMENI TAXI RANK AND EMHLANGENI THEN TURN RIGHT I (R617) BOSTON ROAD AND THEN FOLLOW FORWARD ROUTE TILL CROSS UMNGENI BRIDGE AND TURN LEFT INTO MORLING STREET, TURN RIGHT INTO SOMME STREET TAXI RANK THEN PROCE STRAIGHT CROSS HARVARD STREET, BELL STREET AND THEN TURN LEFT INTO MAIN STREET P HALFWAY TOYOTA, MINI MARKET, ROMAN CATHOLIC CHURCH, SUNFIELD AND THEN TURN LEFT GREENDALE SHOPPING CENTRE AND THEN RETURN ALONG MAIN STREET TILL TURN LEFT INTO GUSH AVE AT MINI MARKET, TURN RIGHT INTO MARE STREET, TURN RIGHT INTO KARKLOOF RO AND PROCEED LEFT INTO MAIN STREET AND TURN RIGHT INTO MORLING STREET AND TURN IN SOMME STREET TAXI RANK.			K AND EMHLANGENI THEN TURN RIGHT INTO DUTE TILL CROSS UMNGENI BRIDGE AND THEI SOMME STREET TAXI RANK THEN PROCEED D THEN TURN LEFT INTO MAIN STREET PASS HURCH, SUNFIELD AND THEN TURN LEFT INTO ONG MAIN STREET TILL TURN LEFT INTO FREET, TURN RIGHT INTO KARKLOOF ROAD		
12.3	1	BOSTON	OPHOMENI TAXI RANK PROCEED INTO M ROAD AND THEN PROCEED TILL TURN R ERATE AS PER ROUTE (2) TO MASUKWAN	IGHT T	TO JOIN (N3) FREEWAY (EAST BOUND) AND
		FREEWAY	(WEST BOUND) AND THEN PROCEED TI	ÌL ΗΌ\	CHURCH STREET, TURN LEFT TO JOIN (N3) WICK AND UNDERBERG OFF RAMP, AT THE THEN OPERATE AS PER FORWARD ROUTE

			transport Department: Transport Province of KwaZulu-Natal			GAZETTE LGKZNG74-2018-JAN REGION: ALL
1)	Ар	plication N	lumber: APP0095217	2)	Gazette Number: LG	KZNG74-2018-JAN
3)	ĪD	plicant: LC NO. 76012 sociation:		4)	Applicant Address: P.O BOX 1107 UMZINTO 4200	
5)		isting Lice NO. 49092	nce Holder: FS JIBA 25440088	6)	Existing Licence Hol P O BOX 11390 UMZINTO UMZINTO KWA-ZULU NATAL 4200	lder Address:
7)		p e of appli ERATING	cation: DECEASED TRANSFER AND NEW LICENCE	8)	Operating Licence N	umber: LKNKZN0113368
9)	Ve	hicle Type	: MINIBUS	10)	1 X 13 (SEATED) + 0	(STANDING)
11)	Re	gion: UGU	-OGWINI			
12.1		ROUTE 1: From Umg and return	ai Rank, into Road D492, into road P245, into along forward route in reverse.	Road	P 197, then proceed to	Umzinto taxi Rank.Offload
12.2		ROUTE 2: Umgai Taxi Rank into D492, join road P197, drop off only, into P223 Road then proceed to Scottsburgh Taxi Rank we drop off only, proceed along M4 to Warwick Avenue in Durban Taxi Rank. Offload and return along forward route in reverse.				
12.3			ki rank into D492, join road P245, into R612, di Offload, load and return along forward route ir			ly and proceed to Highflats
12.4	-		ki Rank into Road D492, join D492, join R102 o Offload and return along forward route in reve		ff only, join Rydea then	proceed to Port Shepstone

			transport Department: Transport Province of KwaZulu-N	atal			GAZETTE LGKZNG74-2018-JAN REGION: ALL
1)	••		lumber: APP0095219		2)	Gazette Number: LG	KZNG74-2018-JAN
3)	ID NO.	62011	/I MZELEMU 35432084 BAMBANANI TAXI ASSC	OCIATION(KZN)	4)	Applicant Address: P O BOX 48545 MUNSTER KWA-ZULU NATAL 4275	
5)			nce Holder: NOT APPLIC APPLICABLE	CABLE	6)	Existing Licence Hol NOT APPLICABLE	der Address:
7)	Туре с	of appli	cation: NEW OPERATIN	G LICENCE	8)	Operating Licence N LGKZN1003000421	umber:
9)	Vehicl	е Туре	: MINIBUS		10)	1 X 15 (SEATED) + 0	(STANDING)
11)	Regior	<mark>ո։</mark> UGU	-OGWINI				
12.1	2.1 FROM MARGATE TAXI RANK TURN LEFT TO MARINE DRIVE, PICK UP AT VILLA DEL SOL, TURN RIG ALFORD AVENUE 61 - TURN LEFT R61 TOLL ROAD, PROCEED WITH TOLL THROUGH SOUTHBHROOM, PICK UP AND DROP OFF SOUTHBROOM, PROCEED ALONG R620 TOWARDS POR EDWARD, PICK UP AND DROPOFF AT SAN LAMEER, PROCEED ON THE R620 TOWARDS TRAFALGAR, PICK AND DROP OFF AT TRAFALGAR PROCEED ON THE R620 TOWARDS MUNSTER, UP AND DROP OFF AT MUNSTER, PROCEED ON THE R620 PICK UP AND DROP OFF AT IZINGOLWI TURN OFF, PROCEED R620 TOWARDS PORT EDWARDS SAME ROUTE BACK TO MARGATE.				DUGH 20 TOWARDS PORT WARDS WARDS MUNSTER,PICK OFF AT IZINGOLWENI		
12.2	2. F	PORT E	DWARD /IZINGOLWENI	BRAEMER/MARGA	ATE RC	DUTE.	
	ALC RO TO LEF PRO	DNG BI AD, EN WARDS T D86 OCEEE	RAEMAR ROAD TOWAR IKONENI STORE-DROP S NZIMANDE, PROCEED 1 TO WOZA PROCEED 1	DS IZÍNGOLWENI, OFF AND PICK UP ALONG PASS EN O BAMBULA TAXI OL, TONGASI TAXI	TURN , PROC TABEN RANK	RIGHT - GRAVEL ROA EED ALONG GRAVEL I SCHOOL, PROCEED TONGAAT ROAD TOV	SOMBISI STORE, TURN
12.3	TO' NZI CEI OFI	WARDS MAKW NTRE, F AT G	RT EDWARD TAXI RANK S MARGATE, PROCEED E ROAD - TAR ROAD PF TURN RIGHT INTO IZING ATE STORE, TONGASI F OZA ROAD, TURN LEFT	R61 PAST PALM E ROCEED TO THE C GOLWENI GRAVEL ROAD D1097,TURN	BEACH, DLD MU ROAD N RIGH	TURN LEFT TOWARD INSTER ROAD – MUN PASS JERICO STOR I D0861 - WOZA ROAD	DS IZINGOLWENI, STER SHOPPING E, PICK UP AND DROP
12.4				TAXI RANK PROCEED ASS JABULANI STORE DILIMA, KWAMKHIZA IND AT NKONENI /			
12.5	SCI MH D20 ALF	GCILIMA TAXI RANK, GCILIMA ROAD, MARGATE, SERVICE - TURN LEFT NKAMPINI - MBAMBI HIGH SCHOOL PICK UP AND DROP OFF, MQADI STOPPING ZONE, TURN RIGHT D203 - BHODISA, STOP AT MHLABULUNGILE SCHOOL, THANDOKUHLE / SHAKA STORE DROP OFF AND PICK UP PROCEED ALON D203, TURN LEFT R61 TOWARDS MARGATE, TURN LEFT AT RAMSGATE TURN OFF, TURN RIGHT AT ALFORD AVENUE, TURN LEFT IN MARINE DRIVE, TURN RIGHT INTO EMOYENI TAXI RANK, RETURN OPPOSITE ROUTE BACK				- BHODISA, STOP AT CK UP PROCEED ALONG OFF, TURN RIGHT AT	
12.6	RAI NO AT AT RO	OPPOSITE ROUTE BACK. FROM MARGATE TAXI RANK TURN LEFT IN R61 MARINE DRIVE PROCEED ON THE R61 TOWARDS RAMSGATE, USE OLD RAMSGATE ROAD - ROAD AT SOUTHBROOM, TURN RIGHT INTO BUSHY VALE NO.1 PROCEED ON GRAVEL ROAD COME OUT AT BUSHY VALE NO.3 D337 - MARINA BEACH, PICK UP AT GCILIMA PHATHWA HIGH SCHOOL, TURN ON THE R102MARINA BEACH, PICK AND DROP OFF ZONE AT SOUTHBROOM, TURN LEFT ON THE R102 TO RAMSGATE, TAKE RAMSGATE TURN OFF ON TOLL ROAD, TURN RIGHT AT ALFORD AVENUE, TURN LEFT IN R61 MARINE DRIVE TURN RIGHT INTO EMOYENI TAXI RANK.				HT INTO BUSHY VALE ARINA BEACH, PICK UP K AND DROP OFF ZONE TURN OFF ON TOLL	



transport Department:

Transport

GAZETTE I GKZNG74-2018-JAN

Province of KwaZulu-Natal

LOIG		14-20	10-0
REG	ON:	ALL	

12.7 **MVUSHINI ROUTE** TURN LEFT INTO MARINE DRIVE, PROCEED STRAIGHT INTO MARINE DRIVE , TURN RIGHT INTO FASCADALE ROAD TURN RIGHT INTO GRAVEL ROAD - OATSLANDS - TOWARDS GAMALAKHE, TURN RIGHT INTO D1097.TURN LEFT INTO D1091 AT BUNGANI STORE PROCEED STRAIGHT INTO GRAVEL ROAD, PICK UP AND DROP OFF AT THE STAR POINTS RANK, MVUTSHINI STOP - OFF AND PICK UP, WILTON ROAD - PROCEED LEFT STOP AT MBHELE STOP - PICK UP AND DROP OFF POINTS, TURN RIGHT MANKUTSHANE ROAD GRAVEL , TURN AROUND AT MANKUTSHANE RANK SAME ROUTE BACK TO MARGATE. 12.8 FROM TAXI RANK TURN RIGHT IN MARINE DRIVE - R61, PROCEED WITH MARINE DRIVE TOWARDS SHELLEY BEACH, MANABA PICK UP ON MARINE DRIVE - GOLDEN MOON, DROP OFF IN MARINE DRIVE -UVONGO BUS STOP UVONGO - MARINE DRIVE PICKUP AND DROP OFF AT ST. MICHAEL-ON- SEA

PROCEED MARINE DRIVE R61 TOWARDS SHELLY BEACH, STOP AT ABRIE SPIES MARINE DRIVE AT PICK UP AND DROP OFF ZONE PROCEED WITH MARINE DRIVE, STOP AND PICK UP IN MARINE DRIVE (OLD DRIVE-IN), PROCEED WITH MARINE DRIVE-PICK UP AND DROP OFF AT OLD MCDONALDS FARM, STOP AND DROP OFF AT PORT SHEPSTONE TECHNIKON PROCEED WITH THE R61 - TURN RIGHT AT QUARRY ROAD INTERSECTION, TURN LEFT IN BAZELY ROAD, TURN LEFT IN CONNER STREET, TURN RIGHT IN MCARTHUR STREET, TURN RIGHT IN DENNIS SHEPSTONE, TURN LEFT IN RYDER STREET ACROSS NELSON MANDELA DRIVE INTO PORT SHEPSTONE TAXI RANK SAME ROUTE BACK.

12.9 8. LAMONT ROUTE - MARGATE.

> FROM MANKUTSHANE RANK, TURN RIGHT GRAVEL ROAD D1091, STOP MONDE HIGH SCHOOL PROCEED ALONG D1091 GRAVEL ROAD, DLAMINI STOP PICK AND DROP OFF, MTHOMBOTHI SCHOOL STOPPING ZONE PROCEED ALONG TO LUDIMOLA CLINIC - PICK AND DROP OFF ZONE, LAMONG BIG STOP - STOP OFF AND PICK UP - DIP TANK, TURN OFF TO SERVICE ROAD NQMWEMABALA, TURN RIGHT TOWARDS SUNDUZA ROAD PROCEED STRAIGHT WITH DINGSTONE GRAVEL ROAD, TURN AROUND AT SUNDUZA TAXI RANK USE THE SAME ROUTE BACK TO MARGATE TAXI RANK AND RETURN.

	transport Department: Transport Province of KwaZulu-Natal		GAZETTE LGKZNG74-2018-JAN REGION: ALL
1)	Application Number: APP0095658	2)	Gazette Number: LGKZNG74-2018-JAN
3)	Applicant: S KHUBONE ID NO. 4704060736082 Association: HIGHFLATS TAXI ASSOCIATION	4)	Applicant Address: P O BOX 282 HIGHFLATS 3306
5)	Existing Licence Holder: NOT APPLICABLE ID NO. NOT APPLICABLE	6)	Existing Licence Holder Address: NOT APPLICABLE
7)	Type of application: NEW OPERATING LICENCE	8)	Operating Licence Number: NOTAVAILABLE
9)	Vehicle Type: MINIBUS	10)	1 X 15 (SEATED) + 0 (STANDING)
11)	Region: SISONKE		
12.1	FROM ST.FAITHS RD IN HIGHFLATS TO NEWCAS	STLE	
12.2 FROM HIGHFLATS TO JOHANNESBURG DIRECT RETURN			
12.3	FROM HIGHFLATS TO GAUTENG DIRECT RETUR	RN	
12.4	FROM HIGHFLATS TO MOUNT FLETCHER DIREC	TRETUR	N
12.5	from highflats to ladysmith direct return		
12.6	FROM HIGHFLATS TO LADYSMITH DIRECT AND I	RETURN.	
12.7	Highflats to Durban FROM HIGHFLATS TAXI RANK, TURN LEFT INTO AND PROCEED TO DURBAN, ENTERING DURBAN INTO MOORE ROAD AND PROCEED TO RANK 10 RANK AS FOLLOWS: FROM SYDNEY ROAD TAXI RANK, RIGHT INTO C GALE STREET AND PROCEED AS PER ROUTE 1	N ALONG 0A IN SYI	THE (M4) SOUTHERN FREEWAY, TURN LEFT DNEY ROAD AND RETURN TO HIGHFLATS TAXI A ROAD OR MC DONALD ROAD, RIGHT INTO
	RANK. INBOUND ROUTE SAME AS ROUTE 1 UP TO M4 THEN: LEFT INTO S INTO WARWICK AVENUE, LEFT INTO ETNA LANE RETURN SUBSTANTIALLY ALONG THE SAME RO	AND PR	OCEED TO ETNA ROAD TAXI RANK, AND
12.8	Highflats to Pietermaritzburg FROM HIGH FLATS TAXI RANK, RIGHT INTO AND TO PORT SHEPSTONE ROAD TAXI RANK IN RICH PIETERMARITZBURG, ENTERING PIETERMARITZ LEFT INTO COMMERCIAL ROAD, RIGHT INTO LO RANK AND RETURN ALONG LONGMARKET STRE LOOP STREET, LEFT INTO COMMERCIAL ROAD IN THE OPPOSITE DIRECTION.	HMOND A ZBURG AI NGMARK EET, RIGH	ND RETURN TO R56 AND PROCEED TO ONG RICHMOND ROAD, ALEXANDRA ROAD, ET STREET, LEFT INTO OLD MARKET TAXI IT INTO BOSCHOFF STREET, RIGHT INTO

	transport Department: Transport Province of KwaZulu-Natal	GAZETTE LGKZNG74-2018-JAN REGION: ALL
12.9	PASSENGERS MAY BE PICKED UP AND / OR SET DOWN ONLY AT DES STOPS, WHICH EXCLUDE BUS STOPS.	SIGNATED TAXI RANKS OR TAXI
	ON INBOUND TRIP TO DURBAN, NO PASSENGERS MAYBE PICKED UF UNTIL REACHING 100A IN SYDNEY ROAD/ETNA LANE.	P EN ROUTE FROM ENTERING N2,
	ON THE RETURN TRIP TO HIGHFLATS, NO PASSENGERS MAY BE SET	T DOWN UNTIL REACHING R612.
	ENTRY OR RANKING ON PRIVATE PROPERTY IS NOT PERMITTED WIT OF THE LANDLORD, A COPY OF WHICH MUST BE SUPPLIED TO THE B	
	WITHOUT HAVING ENTERED INTO AN AGREEMENT WITH OTHER OPE AS CONTEMPLATED BY SECTION 88(2)(B)OF ACT 22 OF 2000, THE PIC PASSENGERS ON SUCH ROUTE IS NOT PERMITTED. A COPY OF SUC SUPPLIED TO THE BOARD.	CKING UP OR SETTING DOWN OF
	RANK PERMITS ISSUED BY THE RESPECTIVE MUNICIPALITIES MUST RESPECT OF ALL LONG DISTANCE DESTINATIONS SUCH AS DURBAN	
	AT RANKS, WHETHER ON STREET OR OFF STREET, ONLY TAXI THAT DERMACATED AREA MAY OCCUPY THE RANK. EXCESS VEHICLES MU	
12.10	HIGHFLATS TO UMZINTO	
	FROM HIGHFLATS TAXI RANK, TURNS LEFT INTO R612 AND PROCEEI RETURN ALONG THE SAME ROUTE.	D TO UMZINTO TAXI RANK AND
12.11	HIGHFLATS TO HLOKOZI FROM HIGHFLATS TAXI RANK INTO R612, TURN INTO AND ALONG P73 RETURN ALONG THE SAME ROUTE.	3 TO HLOKOZI TAXI RANK AND
12.12	HIGHFLATS TO ST FAITHS.	
	FROM HIGHFLATS TAXI RANK TO ST FAITHS TAXI RANK ALONG P68 A	AND RETURN.
12.13	Highflats to Ixopo FROM HIGHFLATS TAXI RANK INTO ALONG R612 TO IXOPO, LEFT INT TAXI RANK IN MAIN STREET AND RETURN TO HIGHFLATS TAXI RANK	
12.14	FROM HIGHFLATS TO BLOEMFONTEIN DIRECT RETURN	
12.15	FROM HIGHFLATS TO BLOEMFONTEIN DIRECT RETURN	
12.16	FROM HIGHFLATS TO NEWCASTLE DIRECT AND RETURN	
12.17	FROM HIGHFLATS TO NEWCASTLE DIRECT AND RETURN	
12.18	FROM HIGHFLATS TO PRETORIA TO A CHURCH SERVICE DIRECT AN	D RETURN
12.19	HIGHFLATS TO NEWCASTLE DIRECT RETURN	
12.20	FROM HIGHFLATS (DURBAN) TO NEWCASTLE	

		transport Department: Transport Province of KwaZulu-Natal		GAZETTE LGKZNG74-2018-JAN REGION: ALL
1)	Application	Number: APP0095672	2)	Gazette Number: LGKZNG74-2018-JAN
3)	ID NO. 20040	ARACOACH CC 00868523 : NOT AVAILABLE	4)	Applicant Address: P.O BOX 42 NEWCASTLE
				2940
5)		ence Holder: NOT APPLICABLE APPLICABLE	6)	Existing Licence Holder Address: NOT APPLICABLE
7)	Type of app MATE)	ication: CONVERSION (LTPS TO LEGITI-	8)	Operating Licence Number: 1326070
9)	Vehicle Type	e: OTHER	10)	1 X 65 (SEATED) + 0 (STANDING)
11)	Region: AMA	AJUBA		
12.1	8.7 KM P/ ENGELBI ROAD TC D332 ST/ KM PASS ROOI PR ROAD P2 P42, 10.7 RIGHT AT TO GROE STARTIN PASS ITH ROAD, 19 ONTO RC STARTIN MOUNTA ROOIWA STARTIN ROAD, 5. SCHOOL KM KEEF STARTIN JUNCTIO GROENV POINT, 2	ASS EKHOMBELA MISSION, 12,7 KM RIGHT RECHT TAMBOEKIESBULT FARM, 20.5 KM F D ENKLANGOSI COMBINED SCHOOL, 40.3 K ARTING POINT, 35,3 KM PASS PRIMARY SC G EBEN EZER FARM, 42.1 KM CONTINUE ON IMARY SCHOOL ON ROAD P279 IN RYKSRU 15, 6.2 KM TURN LEFT AT T JUNCTION PAS KM PASS BAROVELDT TURN OFF, 15.7 KM T JUNCTION ONTO ROAD P269, 20.0 KM F ENVLEI COMBINED. G POINT AT LETHELUNYE PRIMARY SCHO IEMBALETHU PRIMARY SCHOOL IN ESIBAE 0.8 KM TURN LEFT AT T JUNCTION ONTO R DAD P269, 28.6 KM CONTINUE ON ROAD TO G POINT PHOKWENI VILLAGE ON ROAD TO G POINT PHOKWENI VILLAGE ON ROAD P2 IN PRIMARY SCHOOL IN RYKSRUS AREA. G POINT AT MBATHANI PRIMARY SCHOOL L PRIMARY SCHOOL IN RYKSRUS AREA. G POINT AT MBATHANI PRIMARY SCHOOL 4 KM PASS D154 TURN OFF, 9.1 KM TURN I TERMINAL POINT) ONTO ROAD P217, 12.8 2 LEFT AT Y JUNCTION, 20.5 CONTINUE ON G POINT AT AANGELEGEN PRIMARY SCHOOL N ONTO ROAD P217, 7.7 KM ENTER BEROV LEI POLICE STATION ONTO RAD P43 AND I	ATT PASS (M MA HOOL N SAM JS ARI SS BLU 1 PASS PASS I OL ON 3E VIL OAD I 0 GRO 215, 11 D P27 ON TH RIGHT KM EI ROAL OOL OI VELD A PASS	D89 TURN OFF, 28.8 KM CONTINUE ON ROAD N THE CORNER OF P332 AND D378, 6.2 KM LAGE, 13.6 KM ENTE MOOIFONTEIN ON SAME D673, 27.8 KM TURN LEFT AT T- JUNCTION ENVLEI COMBINED SCHOOL. I.1 KM TURN RIGHT AT T-JUNCTION(BLUE 9, 18.0 KM CONTINUE ON ROAD P279 TO HE CORNER OF ROAD P43 AND UNNAMED AT T JUNCTION(GROENVLEI COMBINED NTER BEROVELDT AREA ON SAME ROAD, 19.3 D D181 TO AANGELEGEN PRIMARY SCHOOL. N ROAD D181, 1.2 KM TURN RIGHT AT Y -

			transport Department: Transport Province of KwaZulu-Natal		GAZETTE LGKZNG74-2018-JAN REGION: ALL		
1)	Ар	plication N	Number: APP0095708	2)	Gazette Number: LGKZNG74-2018-JAN		
3)	Applicant: MJ THWALA ID NO. 6409275411087 Association: KLIPRIVER TAXI ASSOCIATION			4)	Applicant Address: PO BOX 2372 LADYSMITH KWA ZULU NATAL		
					3370		
5)	Existing Licence Holder: NOT APPLICABLE ID NO. NOT APPLICABLE			6)	Existing Licence Holder Address: NOT APPLICABLE		
7)	Type of application: NEW OPERATING LICENCE		cation: NEW OPERATING LICENCE	8)	Operating Licence Number: LKNKZN019371		
9)	Vehicle Type: MINIBUS		: MINIBUS	10)	1 X 15 (SEATED) + 0 (STANDING)		
11)	Re	gion: UTH	UKELA				
12.1		2.STEAD	/ILLE TO LADYSMITH / LYELL STREET TAXI	RAN	<		
		Inbound From Steadville Taxi Rank at Madiba Street, join Cemetry Road, turn left to Iliing Road, off and load passengers, turn right to Alfred Street, turn left to Crawshaw Road, join Lyell Street, turn left to Lyell Street Taxi Rank. Outbound From Lyell Street Taxi Rank, turn left to Queen Street, turn right to Lyell Street, join Crawshaw Road, turn right to Alfred Street, turn left to Illing Road, off load and load passengers, turn right to Cemetery Road, join Madiba Road at Steadville Taxi Rank					



12.2

transport

Department: Transport **Province of KwaZulu-Natal**

GAZETTE LGKZNG74-2018-JAN REGION: ALL

CONDITIONS/RESTRICTIONS

1. Passengers may be picked up and/or set down only at designated Taxi Rank or Taxi Stop, which shall exclude Bus Stops.

2. On the inbound trip to Durban, Newcastle, Dundee, Colenso, Greytown no passengers may be picked up enroute from leaving the magisterial of Klipriver until reaching the destination rank.

3. On the return trip to KKlipriver, no passengers may be set down until reaching the Magisterial District of Klipriver.

4. Entry or ranking on private property is not permitted without permission of the Landlord, a copy of which must be supplied to the Board before issue operating licence.

5. Without having entered into an agreement with other operators on a common route, as contemplated by section 88 (2) (B) of Act 22 of 2000, the picking up or setting down of passengers on such route is not permitted. A copy of such agreement must be supplied to the Board.

6. At ranks, whether on -street or off-street, only the taxis that can be accommodated in the demarcated area may occupy the rank, excess vehicles must hold elsewhere at designated holding areas.

7. Rank permits or letters of authority must be produced in respect of all ranks in municipal arrears, in particular major towns and cities.

8. The allocation of any route or portion of a route is subject to the condition that it has been approved and allocated in good faith and that such route will be invalid should it transpire that the route or portion thereof will, or has caused conflict due to it having been approved based on incorrect or false information supplied to the Board or as a result of an error. In such instance the operating licence must be returned to the Board for correction.

9. The vehicle must be covered by motor vehicle insurance as well as personal liability insurance.

			transport Department: Transport Province of KwaZulu-Natal		GAZETTE LGKZNG74-2018-JAN REGION: ALL			
1)	Ар	Application Number: APP0095717			Gazette Number: LGKZNG74-2018-JAN			
Í ID		oplicant: MJ THWALA NO. 6409275411087 ssociation: KLIPRIVER TAXI ASSOCIATION		4)	Applicant Address: 25 BUCKINGHAM ROAD LADYSMITH 3370			
		xisting Licence Holder: NOT APPLICABLE NO. NOT APPLICABLE		6)	Existing Licence Holder Address: NOT APPLICABLE			
7)	Ту	pe of appli	cation: NEW OPERATING LICENCE	8)	Operating Licence Number: NOTAVAILABLE			
9)	Ve	hicle Type: MINIBUS		10)	1 X 15 (SEATED) + 0 (STANDING)			
11)	Re	gion: UTH	UKELA					
12.1		LADYSMITH (ROOSBOOM) TO EMPANGENI (ESIKHALENI) AND RETURN						
12.2		FROM LA	DYSMITH (ROOSBOOM) TO EMPANGENI (E	TH (ROOSBOOM) TO EMPANGENI (ESIKHALENI) AND RETURN				
12.3		FROM LAI	DYSMITH (GREEN POINT) TO MPUMALANG	A (NE	ELSPRUIT) FOR WEEDING AND RETURN			
12.4		FROM LADYSMITH(MODEL KLOOF) TO BULWER FOR WEEDING AND RETURN						
12.5		FROM KWATHELAPHI TO EZINGOLWENI FOR CHURCH MEETING AND RETURN.						
12.6		FROM LADYSMITH (STEADVILLE) TO KIMBERLY FOR WEDDING AND RETURN						
12.7		FROM LADYSMITH(WATERSMEET) TO UTRECHT FOR COMMINITY MEETING AND RUTURN						
12.8		FROM LADYSMITH(KWAMANZINI) TO JOHANNESBURG(SOWETO)FOR CHURCH AND RETURN						
12.9		TRANSPORTING CHURCH MEMBERS FROM MATIWANE(LADYSMITH) TO JABULANI (JOHANNESBURG) AND RETURN.						
12.1	0	FROM LADYSMITH TO NDWEDWE FOR CHURCH AND RETURN.						
12.1 ⁻	1	CONVEYI	NG CHURCH MEMBERS FROM WATERSME	AD (L	ADYSMITH) TO JOHANNESBURG AND RETUR	RN		
12.1	2	FROM WATERSMEETH (LADYSMITH) TO SOWETO (JOHANNESBURG) CONVEYING CHURCH MEMBERS AND RETURN						
12.1	3	FROM LAI	DYSMITH (WATERSMEET)TO JOHANNESBU	JRG (/	ALEXANDRA) FOR CHURCH AND RETURN.			
12.14	4	FROM LAI	DYSMITH (EZAKHENI) TO JOHANNESBURG	(VOS	SLOORUS) FOR CHURCH AND RETURN.			
12.1	5	FROM LAI	DYSMITH TO PORT SHEPSTONE CONVEYIN	NG CH	HURCH MEMBERS AND RETURN			
12.1	6	FROM LA	DYSMITH TO JOHANNESBURG(SOWETO) C	ONVE	EYING CHURCH MEMBERS AND RETURN.			
12.1	7	FROM LAI		RG(S	PREADVIEW) CONVEYING CHURCH MEMBEF	۲S		
12.1	8	FROM LAI	DYSMITH TO MPUMALANGA(MIDDLEBURG)) CON	IVEYING CHURCH MEMBERS AND RETURN.			
12.1	9	FROM ENKUNZI(LADYSMINT) TO SOWETO JOHANNESBURG CONVEYING CHURCH MEMBERS A RETURN						
12.2	0	RETURN.		DRTH) CONVEYING CHURCH MEMBERS AND				
12.2 ⁻	1	FROM EN RETURN	H) CONVEYING CHURCH MEMBERS AND					
12.2	2.22 FROM LADYSMITH TO NELSPRUIT ATTENDING CHURCH CONFERENCE AND RETURN				CONFERENCE AND RETURN			
12.2	2.23 FROM LADYSMITH TO NELSPRUIT CONVEYING CHURCH MEMBERS AND RETURN		MEMBERS AND RETURN					
12.2	24 FROM LADYSMITH TO JOHANNESBURG CONVEYING CHURCH MEMBERS AND RETURN.							



transport

Department:

GAZETTE LGKZNG74-2018-JAN

SR.				LGKZNG74-2018-JAN			
	NUME SAUK	Transport Province of KwaZulu-Natal		REGION: ALL			
12.25	FROM LADYSMITH TO INANDA CONVEYING CHURCH MEMBERS AND RETURN.						
12.26	FROM LADYSMITH (MATIWANE) TO PIETERMARITZBURG (SCOTTVILLE) CONVEYING FAMILY MEMBERS FOR A GRADUATION CEREMONY AND RETURN						
12.27	FROM LA	ADYSMITH (WATERSMEET) TO PRET DDING AND RETURN.	TORIA(AKASIA CITY HALL) CONVEY	ING FAMILY MEMBERS			
12.28	FROM LADYSMITH (ROOSBOOM) TO IMPENDLE (KANZINGA) CONVEYING FAMILY MEMBERS FOR UMSEBENZI AND RETURN						
12.29	FROM LADYSMITH(DRIEFONTEIN) TO KOKSTAD(BHONGWENI) CONVEYING CHURCH MEMBERS AND RETURN.						
12.30		ADYSMITH(STEADVILLE) TO LIMPON G AND RETURN	/PO(THOHOYANDOU) CONVEYING	FAMILY MEMBERS FOR			
12.31	FROM LADYSMITH(DORRENHOED) TO PORT ELIZABETH CONVEYING FAMILY MEMBERS FOR WEDD AND RETURN						
12.32		ADYSMITH (WATERSMEET) TO JOHA JRCH AND RETURN	ANNESBURG (SOWETO) CONVEYIN	IG CHURCH MEMBERS			
12.33		ATERSMEET TO JOHANNESBURG (AND RETURN	SOWETO) CONVEYING CHURCH N	EMBERS FOR CHURCH			
12.34	FROM LA	ADYSMITH TO NDWEDWE CONVEYI	NG CHURCH MEMBERS FOR CHUF	RCH AND RETURN.			
12.35	FROM LA	ADYSMITH TO INGOME CONVEYING	MEMBERS FOR CHURCH AND RE	TURN.			
12.36	FROM LA	ADYSMITH TO INGOME CONVEYING	CHURCH MEMBERS FOR CHURCH	AND RETURN.			
12.37	FROM LADYSMITH (WATERMEET) TO ENGOME CONVEYING CHURCH MEMBERS FOR CHURCH SERVICE AND RETURN						
12.38	FROM LADYSMITH (TOWN) TO NORTH WEST (WARMBATH - BELA BELA) CONVEYING FOREVER LIVING PROJECT FOR PRESENTATION AND RETURN						
12.39	FROM LADYSMITH TO RUSTANBURG CONVEYING FAMILY MEMBERS FOR FUNERAL AND RETURN.						
12.40	FROM LA RETURN	ADYSIMTH TO JOZINI CONVEYING J	OBSKOP FUNERAL SERVICE MEM	BERS FOR MEETING AND			
12.41	FROM LADYSMITH(EZAKHENI) TO VRYHEID CONVEYING COMMUNITY MEMBERS FOR LAND MEETING AND RETURN.						
12.42	FROM LADYSMITH TO JOHANNESBURG CONVEYING COMMUNITY MEMBERS TO BUY GOODS AND RETURN						
12.43		ITH (TOWN) TO NEWCASTLE (EMAD ENCE AND RETURN	ADENI) CONVEYING CHURCH MEN	MBERS FOR CHURCH			
12.44	CONVEY	ING CHURCH MEMBERS FROM LAD	YSMITH TO TONGAAT AND RETUR	RN			
12.45	CONVEY	ING CHURCH MEMBERS FROM LAD	YSMITH TO TONGAAT AND RETUR	RN			
12.46	FROM LADYSMITH (DRIEFINTEIN) TO GAUTENG (VOSLOORUS) CONVEYING CHURCH MEMBERS FOR UNVEILING AND RETURN						
12.47	FROM LADYSMITH (NTABAZWE) TO PIETERMARITZBURG (THORNVILLE) CONVEYING IZINTOMBI TO EMKHOSINI AND RETURN						
12.48	FROM LA	ADYSMITH TO NEWCASTLE CONVEY	YING CHOIR FOR COMPETITIONS A	AND RETURN			
12.49		ADYSMITH(KWATHELAPHI) TO DURE EETING AND RETURN	BAN(EZINQELENI) CONVEYING CO	MMUNITY MEMBERS FOR			
12.50		ADYSMITH(TOWN) TO JOHANNESBL AND RETURN	IRG(TOWN) CONVEYING COMMUN	ITY MEMBERS TO BUY			

CHURCH SERVICE AND RETURN FROM LADYSMITH(MATHONDWANE) TO JOHANNESBURG CONVEYING CHURCH MEMBERS FOR 12.53 CHURCH SERVICE AND RETURN



Transport Province of KwaZulu-Natal



LEASED NO.	Province of KwaZulu-Natal	REGION: ALL
12.54	FROM LADYSMITH TO JOHANNESBURG CONVEY	ING FAMILY MEMBERS FOR FUNERAL AND RETURN.
12.55	FROM LADYSMITH TO PIETERMARITZBURG(HLA CHURCH AND RETURN.	THIKHULU) CONVEYING CHURCH MEMBERS FOR
12.56	FROM LADYSMITH(TOWN) TO NELSPRUITS (MPL CHURCH CONFERENCE AND RETURN	IMALANGA) CONVEYING CHURCH MEMBERS FOR
12.57	FROM LADYSMITH(TOWN) TO NELSPRUITS(MPU CHURCH CONFERENCE AND RETURN	MALANGA) CONVEYING CHURCH MEMBERS FOR
12.58	FROM LADYSMITH TO NEWCASTLE (CHINA CITY	CONVEYING GUESTS FOR SHOPPING AND RETURN.
12.59	FROM ESTCOURT (WEMBEZI) TO NEWCASTLE C RETURN	ONVEYING COMMUNITY MEMBERS FOR FUNERAL AND
12.60	FROM LADYSMITH(EZAKHENI) TO VRYHEID CON RETURN.	VEYING COMMUNITY MEMBERS FOR LAND EVENT AND
12.61	FROM LADYSMITH TO FREE STATE CONVEYING	CHURCH MEMBERS FOR CHURCH AND RETURN.
12.62	FROM LADYSMITH TO PORT ELIZABETH CONVEY	ING CHURCH MEMBERS FOR CHURCH AND RETURN.
12.63	FROM LADYSMITH TO JOHANNESBURG CONVEY	ING CHURCH MEMBERS FOR CHURCH SERVICE AND
12.64	FROM LADYSMITH TO EASTERN CAPE CONVEYI RETURN	NG CHURCH MEMBERS FOR CHURCH SERVICES AND
12.65	FROM LADYSMITH (STEADVILLE) TO DURBAN (B AND RETURN.	EACH) CONVEYING COMMUNITY CHILDREN FOR TRIP
12.66	FROM LADYSMITH TO DURBAN (INANDA) CONVE	YING FAMILY MEMBERS FOR UMABO AND RETURN
12.67	FROM LADYSIMTH TO VOLKRUST CONVEYNG C	OMMUNITY MEMBERS FOR MEETING AND RETURN.
12.68	FROM LADYSMITH TO VRYHEID CONVEYING FAI	AILY MEMBERS FOR UMEMBESO AND RETURN.
12.69	FROM WATERSMEET (LADYSMITH) CONVEYING AND RETURN.	CHURCH MEMBERS TO SOWETO (JOHANNESBURG)
12.70	FROM LADYSMITH TO JOHANNESBURG CONVEY RETURN.	ING COMMUNITY MEMBERS TO BUY GOODS AND
12.71	FROM LADYSMITH TO WELKOM CONVEYING FAI	AILY MEMBERS FOR WEDDING AND RETURN.
12.72	FROM WATERSMEET (LADYSMITH) CONVEYING	CHURCH MEMBERS TO PIET RITIEF AND RETURN .
12.73	FROM WATERSMEET(LADYSMITH) TO PIET RETI CONFERENCE MEETING AND RETURN.	EF CONVEYING CHURCH MEMBERS FOR CHURCH
12.74	FROM LADYSMITH TO PIET RETIEF CONVEYING RETURN.	CHURCH MEMBERS FOR CHURCH CONFERENCE AND
12.75	FROM LADYSMITH(ST.CHADS) TO NEWCASTLE (RETURN.	CONVEYING FAMILY MEMBERS TO BUY GOODS AND
12.76	FROM LADYSMITH (NKUTHU) TO DURBAN (KWAE CHURCH SERVICE AND RETURN.	DABEKA) CONVEYING CHURCH MEMBERS FOR
12.77	FROM LADYSMITH TO JOHANNESBURG CONVEY RETURN.	ING COMMUNITY MEMBERS TO BUY GOODS AND
12.78	FROM LADYSMITH TO JOHANNESBURG (EPHEFE SERVICE AND RETURN.	ENI) CONVEYING CHURCH MEMBERS FOR CHURCH
12.79	FROM LADYSMITH TO JOHANNESBURG CONVEY RETURN.	ING SOCIETY MEMBERS FOR THE MEETING AND
12.80	FROM LADYSIMTH(ROOSBOOM) TO FREE STATE MEETING AND RETURN.	(WARDEN) CONVEYING COMMUNITY MEMBERS FOR
12.81	FROM LADYSMITH CONVEYING KLIPRIVER EXEC	UTIVE TO JOHANNESBURG AND RETURN
12.82	FROM LADYSMITH TO DURBAN CONVEYING COM	MUNITY MEMBERS FOR TRIP AND RETURN.



Transport Province of KwaZulu-Natal



SUKU	
12.83	FROM LADYSMITH TO PIETERMARITZBURG (TOWN) COMMUNITY MEMBERS FOR MEETING AND RETURN.
12.84	FROM LADYSMITH TO PORT SHEPSTONE(TOWN) CONVEYING TEACHERS FOR FAREWELL PARTY AND RETURN.
12.85	FROM LADYSMITH TO PIETERMARITZBURG CONVEYING TEACHERS FOR FAREWELL PARTY AND RETURN.
12.86	FROM LADYSMITH (DRIFONTEIN) TO JOHANNESBURG (BRAAMFONTEIN) CONVEYING CHOIR FOR COMPETITION AND RETURN
12.87	FROM LADYSMITH TO JOHANNESBURG(TOWN) CONVEYING COMMUNITY MEMBERS TO BUY GOODS AND RETURN.
12.88	FROM LADYSMITH TO JOHANNESBURG(BRAMFONTEIN) CONVEYING CHOIR FOR COMPETITION AND RETURN.
12.89	FROM LADYSMITH TO DURBAN CONVEYING FAMILY MEMBERS FOR UMEMBESO AND RETURN.
12.90	FROM LADYSMITH(EZAKHENI) TO MPUMALANGA(EMERLO) CONVEYING FAMILY MEMBERS FOR WEDDING AND RETURN.
12.91	FROM LADYSMITH TO JOHANNESBURG(TSAKANE) CONVEYING CHURCH MEMBERS FOR CHURCH AND RETURN.
12.92	FROM LADYSMITH(TOWN) TO JOHANNESBURG(CITY) CONVEYING COMMUNITY TO BUY GOODS AND RETURN.
12.93	FROM LADYSMITH TO MELMOTH CONVEYING CHURCH MEMBERS FOR CHURCH SERVICE AND RETURN.
12.94	FROM LADYSMITH(TOWN) TO NELSPRUIT(TOWN) CONVEYING FAMILY MEMBERS FOR FAMILY GATHERING AND RETURN.
12.95	FROM LADYSMITH TO NELSPRUIT(GRASSKOP) CONVEYING FAMILY MEMBERS FOR FAMILY GATHERING AND RETURN.
12.96	FROM LADYSMITH TO FREE STATE(FICKSBURG) CONVEYING WORKERS FOR FUNERAL AND RETURN.
12.97	FROM LADYSMITH TO FREE STATE(FICKSBURG) AND RETURN
12.98	FROM LADYSMITH TO JOHANNESBURG CONVEYING FAMILY MEMBERS FOR A WEDDING AND RETURN.
12.99	FROM LADYSMITH (PEACETOWN) TO HOWICK (MIDMAR DAM) CONVEYING CHURCH MEMBERS FOR CHURCH SERVICE AND RETURN.
12.100	FROM LADYSMITH(WATERSMEET) TO JOHANNESBURG(VLAKFONTEIN) CONVEYING FAMILY MEMBERS FOR UMEMBESO AND RETURN.
12.101	FROM LADYSMITH TO BLOEMFONTEIN(TOWN) CONVEYING FAMILY MEMBERS FOR WEDDING AND RETURN.
12.102	FROM LADYSMITH TO NELSPRUIT(TOWN) CONVEYING CHURCH MEMBERS FOR CHURCH CONFERENCE AND RETURN.
12.103	FROM LADYSMITH TO JOHANNESBURG TO PICKUP CHURCH MEMBERS AND RETURN.
12.104	LADYSMITH TO NELSPRUIT CONVEYING CHURCH MEMBERS FOR CHURCH CONFERENCE AND RETURN.
12.105	FROM LADYSMITH TO JOHANNESBURG(KAGISO) CONVEYING FAMILY MEMBERS FOR FUNERAL AND RETURN
12.106	FROM LADYSMITH TO MATATIYELA CONVEYING CHURCH MEMBERS FOR CHURCH AND RETURN
12.107	FROM LADYSMITH TO BIZANA CONVEYING FAMILY MEMBERS FOR UMEMBESO AND RETURN.
12.108	FROM LADYSMITH TO VRYHIED CONVEYING FAMILY MEMBERS FOR WEDDING AND RETURN.
12.109	FROM LADYSMITH(WATERSMEET) TO QWAQWA(NALEDI) CONVEYING FAMILY MEMBERS FOR A FUNERAL AND RETURN.
12.110	FROM LADYSMITH(EZAKHENI) TO JOHANNESBURG(ROODEPOORT) CONVEYING FAMILY FOR A TRIP AND RETURN.
12.111	FROM LADYSMITH TO RICHARDSBAY CONVEYING FAMILY MEMBERS FOR TRIP AND RETURN.



transport

Department: Transport Province of KwaZulu-Natal

GAZETTE LGKZNG74-2018-JAN

12.112	FROM LADYSMITH TO DURBAN (VERULAM) CONVEYING CHURCH MEMBERS FOR CHURCH AND RETURN.
12.113	FROM LADYSMITH TO DURBAN (VERULAM) CONVEYING CHURCH MEMBERS FOR CHURCH AND RETURN.
12.114	FROM LADYSMITH TO EASTERN CAPE (MTHATHA) CONVEYING CHURCH MEMBERS FOR FUNERAL AND RETURN.
12.115	FROM LADYSMITH(TOWN) TO JOHANNESBURG(TOWN) CONVEYING COMMUNITY MEMBERS TO BUY GOODS AND RETURN.
12.116	FROM LADYSMITH (TOWN) TO JOHANNESBURG(TOWN) CONVEYING COMMUNITY TO BUY GOODS AND RETURN.
12.117	FROM LADYSMITH TO DUTSHWA CONVEYING FAMILY MEMBERS FOR FUNERAL AND RETURN.
12.118	FROM LADYSMITH TO JOHANNESBURG CONVEYING CHURCH MEMBERS TO RECORD ALBUM AND RETURN
12.119	FROM LADYSMITH TO JOHANNESBURG CONVEYING CONSUMERS TO BUY GOODS AND RETURN
12.120	FROM LADYSMITH TO JOHANNESBURG TO BUY GOODS AND RETURN
12.121	FROM LADYSMITH TO JOHANNESBURG (VOSLORUS) CONVEYING FAMILY MEMBERS TO A FUNERAL AND RETURN
	FROM LADYSMITH (WATERSMEET) TO JOHANNESBURG(TSEPITSONG) COVEYING FAMILY MEMBERS TO FUNERAL AND RETURN
	FROM LADYSMITH TO MPUMALANGA (NELSPRUIT) CONVEYING CHURCH MEMBERS FOR CHURCH CONFERENCE AND RETURN
12.124	FROM LADYSMITH TO ULUNDI(EMAHLABATHINI) CONVEYING CHURCH MEMBERS TO CHURCH CONFERENCE AND RETURN
12.125	FROM LADYSMITH TO DURBAN CONVEYING CONVEYING COMMUNITY MEMBERS FOR VISIT AND RETURN
12.126	FROM LADYSMITH TO RICHARDSBAY (TOWN) CONVEYING CHURCH MEMBERS FOR CHURCH SERVICE AND RETURN
12.127	FROM LADYSMITH TO DURBAN (ISIPINGO) CONVEYING CHURCH MEMBERS FOR CHURCH SERVICE AND RETURN
12.128	FROM LADYSMITH TO PRETORIA (MAMELODI) CONVEYING CHURCH MEMBERS FOR CHURCH SERVICE AND RETURN
12.129	FROM MATHONDWANA LADYSMITH CONVEYING CHUCH MEMBERS TO ERMELO (MPUMALANGA) FOREL CHURCH EVENT AND RETURN.
12.130	FROM LADYSMITH TO EMTHWALUME CONVEYING CHURCH MEMBERS FOR CHURCH SERVICE ABD RETURN
12.131	FROM LADYSMITH CONVEYING CHURCH MEMBERS TO ERMELO FOR CHURCH EVENT AND RETURN.
	BERGVILLE TO JOHANNESBURG(SOWETO) CONVEYING CHURCH MEMBERS FOR GOOD FRIDAY AND RETURN
12.133	FROM LADYSMITH TO JOHANNESBURG (VOOSLORUS) CONEYING CHURCH MEMBERS FOR CHURCH SERVICE AND RETURN
12.134	FROM LADYSMITH TO MPUMALANGA(ERMELO) CONVEYING CHURCH MEMBERS FOR GOOD FRIDAY
12.135	FROM BERGVILE TO JOHANNESBURG(SOWETO) CONEYING CHURCH MEMBERS FOR GOOD FRIDAY AND RETURN
12.136	FROM WATERSMEET LADYSMITH TO VOLSLORUST JOHANNESBURG CONVEYING CHURH MEMBERS AND RETURN.
12.137	FROM LADYSMITH TO EMPANGENI CONVEYING CHURCH MEMBERS AND RETURN
12.138	FROM LADYSMITH TO EMPANGENI CONVEYING CHURCH MEMBERS AND RETURN.
12.139	FROM LADYSMITH CONVEYING CHURCH MEMBERS TO JOHANNESBURG (DOBSONVILLE) AND RETURN



Department: Transport Province of KwaZulu-Natal

12.140	FROM LADYSMTH(STEADVILLE) TO PORTSHERPSTONE(GAMALAKHE) CONVEYING CHURCH MEMBERS FOR CHURCH CONVENTION AND RETURN.
12.141	FROM LADYSMITH TO JOHANNESBURG CONVEYING COMMUNITY MEMBERS TO BUY GOOD AND RETURN
12.142	FROM LADYSMITH TO JOHANNESBURG CONVEYING COMMUNITY MEMBERS TO BUY GOODS AND RETURN
12.143	FROM LADYSMITH TO NEWCASTLE CONVEYING SOCCER PLAYERS FOR SOCCER TOURNAMENT AND RETURN.
12.144	FROM LADYSMITH TO JOHANNESBURG CONVEYING TEAM MEMBERS FOR FOOTBALL MEETING AND RETURN.
12.145	FROM LADYSMITH TO JOHANNESBURG(RANDBURG) CONVEYING GLOBAL RALLY FOREVER LIVING MEMBERS FOR PRESANTATION AND RETURN.
12.146	FROM LADYSMITH TO DEYI (BETWEEN HARDING AND IXOPO) CONVEYING METHODIST CHURCH ME MBERS FOR CONVENTION AND RETURN
12.147	FROM LADYSMITH CONVEYING STAFF MEMBERS TO JOHANNESBURG AND RETURN.
12.148	FROM LADYSMITH TO PORT SHERSTONE(MARGATE) CONVEYING FAMILY MEMBERS FOR MEMBESO AND RETURN
12.149	FROM LADYSMITH TO BLOEMFONTEIN CONVEYING FAMILY MEMBERS FOR UMEMBESO AND RETURN.
12.150	FROM LADYSMITH(NKUTHU) TO EASTERN-CAPE(GRAAF REINEK) CONVEYING FAMILY MEMBERS FOR FUNERAL AND RETURN
12.151	FROM LADYSMITH (TOWN) TO JOHANNESBURG (TOWN) CONVEYING COMMUNITY MEMBERS TO BUY GOODS AND RETURN
12.152	LADYSMITH (TOWN) TO JOHANNESBURG (TOWN) CONVEYING COMMUNUTY MEMBERS TO BUY GOODS AND RETURN
12.153	FROM LADYSMITH TO JOHANNESBURG (ALBERTON) CONVEYING FAMILY MEMBERS FOR FUNERAL AND RETURN
12.154	FROM LADYSMITH TO JOHANNESBURG(JABULANI) COVNEYING FAMILY MEMBERS FOR UNVEILLING AND RETURN.
12.155	FROM LADYSMITH TO JOHANNESBURG CONVEYING CHURCH MEMBERS FOR CHURCH SERVICE AND RETURN
12.156	from ladysmith to Johannesburg conveying community members to buy goods and return.
12.157	from ladysmith to Johannesburg conveying community members to buy goods and return.
12.158	FROM LADYSMITH TO RICHARDS BAY CONVEYING MAGWABABA HIGH SCHOOL EDUCATORS FOR A TRIP AND RETURN
12.159	from ladysmith to Mpumalanga(white river) conveying church and return.
12.160	FROM LADYSMITH TO NEWCASTLE CONVEYING LADYSMITH RUBY CLUB AND RETURN.
12.161	from ladysmith to Johannesburg conveying community members to buy goods and return.
12.162	from ladysmith to Johannesburg conveying church members and return.
12.163	from ladysmith to nelpruit conveying church members and return.
12.164	FROM LADYSMITH TO EMPANGENI CONVEYING CHURCH AND RETURN.
12.165	FROM LADYSMITH TO FREESTATE CONVEYING ORLANDO PIRATES SUPPOTERS AND RETURN.
12.166	FROM LADYSMITH TO VOLKRUST CONVEYING RUGBY TEAM FOR SPORTS EVENT AND RETURN
12.167	FROM LADYSMITH TO QWAQWA CONVEYING CHURCH MEMBERS FOR CHURCH SERVICE AND RETURN
12.168	from ladysmith to Durban conveying church members for church service and return
12.169	from ladysmith to Ermelo conveying church members and return.



Department: Transport **Province of KwaZulu-Natal** GAZETTE LGKZNG74-2018-JAN

12.170	FROM LADYSMITH TO SWAZINI BOARDER(MAHAMBA) CONVEYING CHURCH AND RETURN.
12.171	FROM LADYSMITH TO DURBAN CONVEYING CHURCH AND RETURN.
12.172	FROM LADYSMITH TO PAULPIETERSBURG(EDUMBE) CONVEYING CHURCH MEMBERS FOR CHURCH SERVICE AND RETURN
12.173	FROM LADYSMITH TO NEWCASTLE CONVEYING CHURCH AND RETURN.
12.174	from ladysmith to Durban(umlazi) conveying church members for church service and return
12.175	from ladysmith to QwaQwa(bluegamboech) conveying church members for church service and return
12.176	from ladysmith(ezakheni) to Johannesburg(Soweto) conveying church and return.
12.177	FROM LADYSMITH TO STANDARTON CONVEYING CHURCH MEMBERS FOR CHURCH SERVICE AND RETURN
12.178	from ladysmith to Durban(point) conveying church and return.
12.179	from ladysmith(baldaskraal) to Vryheid conveying church members and return.
12.180	from ladysmith to swazini boarder(mahamba) conveying church and return.
12.181	LADYSMITH TO QWAQWA CONVEYING CHURCH MEMBERS FOR CHURCH SERVICE AND RETURN
12.182	FROM LADYSMITH TO JOHANNESBURG(SOWETO) CONVEYING CHURCH MEMBERS FOR CHURCH SERVICE AND RETURN
12.183	from ladysmith to Newcastle conveying church members and return
12.184	from ladysmith to Ermelo conveying church members and return.
12.185	FROM KLIPRIVER(EZAKHENA) TO STANGER CONVEYING CHURCH MEMBERS FOR CHURCH SERVICE AND RETURN
12.186	FROM LADYSMITH(EZAKHENI) TO JOHANNESBURG(SOWETO) CONVEYING CHURCH MEMBERS FOR CHURCH AND RETURN
12.187	FROM LADYSMITH TO DURBAN(EMLAZI) CONVEYING CHURCH MEMBERS AND RETURN.
12.188	FROM DOORNHOEK (LADYSMITH) CONVEYING CHURCH MEMBERS TO DOORNHOEK (MPUMALANGA) AND RETURN.
12.189	FROM LADYSMITH TO DURBAN(MOUTCLIARE) CONVEYING CHURCH MEMBERS AND RETURN.
12.190	FROM LADYSMITH TO MONDLO CONVEYING CHURCH MEMBERS FOR CHURCH SERVICE AND RETURN
12.191	FROM LADYSMITH TO HAMAMBA(BOURDER GATE) CONVEYING CHURCH MEMBERS FOR CHURCH MEMBERS
12.192	FROM LADYSMITH TO PIETERMARITZBURG(IMBALI) CONVEYING CHURCH MEMBERS FOR CHURCH SERVIVE AND RETURN
12.193	FROM LADYSMITH TO NKANDLA CONVEYING CHURCH MEMBERS FOR CHURCH SERVICE AND RETURN
12.194	FROM EKUVUKENI (LADYSMITH) CONVEYING CHURCH TO AMATUBATUBA AND RETURN.
12.195	FROM LADYSMITH CONVEYING CHURCH TO NKANDA AND RETURN.
12.196	FROM LADYSMITH CONVEYING CHURCH MEMBERS TO NONGOMA AND RETURN.
12.197	FROM LADYSMITTH TO NEWCASTLE CONVEYING CHURCH MEMBERS AND RETURN.
12.198	FROM LADYSMITH(WATERSMEET) TO EMZINTO(EMALANGENI) CONVEYING FAMILY MEMBERS FOR UMEMBESO AND RETURN.
12.199	FROM LADYSMITH(ROOSBOOM) TO EASTERN CAPE(MTHATHA) CONVEYING FAMILY MEMBERS FOR UMEMBESO AND RETURN.
12.200	FROM LADYSMITH TO JOHANNESBURG(CITY) CONVEYING FAMILY MEMBERS FOR FAMILY GATHERING AND RETURN.



Department: Transport **Province of KwaZulu-Natal**

12.201	from ladysmith to greytown(enhlalakahle) conveying church members for church and return.
12.202	FROM LADYSMITH TO JOHANNESBURG(THOKOZA) CONVEYING WEDDING AND RETURN.
12.203	FROM LADYSMITH TO JOHANNESBURG(MLETSANA) CONVEYING CHURCH AND RETURN.
12.204	FROM LADYSMITH TO JOHANNESBURG CONVEYING COMMUNITY MEMBER TO BUY GOODS AND RETURN.
12.205	from ladysmith to Johannesburg conveying family members for funeral and return
12.206	FROM LADYSMITH TO JOHANNESBURG CONVEYING WEDDING AND RETURN.
12.207	FROM LADYSMITH(STEADVILLE) TO eMPANGENI (KWADLANGEZWA) CONVEYING FAMILY MEMBERS TO ATTEND GRADUATION AND RETURN
12.208	FROM LADYSMITH TO WATERVAAL CONVEYING FAMILY MEMBERS FOR VISIT AND RETURN.
12.209	from ladysmith to paulpietersburg conveying church members and return.
12.210	from ladysmith to Standerton(sakhile location) conveying magwababa high school teachers for funeral and return.
12.211	from ladysmith conveying church members to paulpietersburg(dumbe) for church and return
12.212	from ladysmith to QwaQwa conveying church members for church service and return.
12.213	from ladysmith to Pretoria conveying church members for church service and return
12.214	from ladysmith to Ermelo conveying family members for funeral and return.
12.215	from ladysmith to Johannesburg conveying community members to buy goods and return.
12.216	FROM LADYSMITH TO JOHANNESBURG(THEMBISA) CONVEYING FAMILY MEMBERS FOR TRADITIONAL CEREMONY AND RETURN.
12.217	from ladysmith conveying church members to newastle for church conference direct and return.
12.218	from ladysmith to Newcastle(town) conveying teachers and return.
12.219	from ladysmith conveying church members to Newcastle(flebhu) for church members and return
12.220	from ladysmith (drifontein) conveying family members to Bloemfontein for graduation and return
12.221	church members to attend local preacher's association convention
12.222	from ladysmith(ezakheni) conveying soccer supporters to Durban(moses mabida stadium) to watch soccer and return
12.223	FROM LADYSMITH TO NKANDLA CONVEYING FAMILY MEMBERS FOR WEDDING AND RETURN
12.224	FROM LADYSMITH CONVEYING FAMILY MEMBERS TO Nkandla FOR WEDDING AND RETURN
12.225	FROM LADYSMITH CONVEYING CHURCH MEMBERS TO QWAQWA FOR CHURCH SERVICE DIRECT AND RETURN
	FROM LADYSMITH CONVEYING FAMILY MEMBERS TO MPUMALANGA(KWAGGFOTEIN) FOR FAMILY GATHERING DIRECT AND RETURN
	FROM LADYSMITH CONVEYING CHURCH MEMBERS TO NELSPRUIT(REITZ) FOR CHURCH SERVICE AND RETURN
12.228	from ladysmith conveying church members to Krugersdorp and return.
12.229	FROM LADYSMITH(PEACETOWN) CONVEYING NDABA FAMILY TO DURBAN(PINETOWN) FOR FAMILY GATHERING AND RETURN
12.230	FROM LADYSMITH CONVEYING CHURCH MEMBERS TO MARGATE (PORTSHEPSTONE) AND RETURN.
12.231	from ladysmith conveying apolistic faith mission church members to Durban(moses mabida stadium) for church congregation and return
12.232	from ladysmith to pongolo conveying church members for church service and return



Department: Transport Province of KwaZulu-Nata

- Carlos and	Province of KwaZulu-Natal	REGION: ALL
12.233	from watersmeet ladysmith conveying church member	rs to phongolo and return.
12.234	from ladysmith conveying church members to Nkandla	a for church service direct and return
12.235	FROM LADYSMITH(MATIWANESKOP) CONVEYING DIRECT AND RETURN	CHURCH MEMBERS TO BERGVILLE FOR FUNERAL
12.236	FROM EZAKHENI LADYSMITH CONVEYING CHUR	CH MEMBERS TO PIETERMARITZBURG AND RETURN.
12.237	FROM LADYSMITH TO DURBAN AND RETURN.	
12.238	FROM LADYSMITHI CONVEYING FAMILY MEMBEF RETURN	RS TO NKANDLA(NKONISA) FOR WEDDING DIRECT AND
12.239	FROM KLIPRIVER TO NEWCASTLE CONVEYING C	HURCH MEMBERS FOR CONFERENCE DIRECT AND
12.240	FROM LADYSMITHI TO NECASTLE CONVEYING C	HURCH MEMBERS FOR CHURCH DIRECT AND RETURN
12.241	FROM LADYSMITH CONVEYING LAVITA MEMBER	S TO PRETORIA AND RETURN.
12.242	FROM LADYSMITH TO DURBAN CONVEYING SCH RETURN	OOL CHILDREN FOR SCHOOL PROJECT DIRECT AND
12.243	FROM LADYSMITH TO DURBAN CONVEYING CHU RETURN	RCH MEMBERS FOR CHURCH SERVICE DIRECT AND
12.244	from klipriver to Newcastle conveying church member	s for church service and return
12.245	from ladysmith to eastern-cape(willowvale) conveying	family members for wedding and return
12.246	ladysmith to eastern cape(willowvale) conveying famil	y members for wedding
12.247	from ladysmith to eastern-cape(willowvale) conveying	community members for wedding and return
12.248	FROM Ladysmith to dannhauser conveying communit	y club for social event and return
12.249	from ladysmith to dannhauser conveying community c	lub for social event and return
12.250	FROM LADYSMITH TO EASTERN-CAPE(WILLOWV DIRECT AND RETURN	ALE) CONVEYING FAMILY MEMBERS FOR WEDDING
12.251	FROM LADYSMITH TO JOHANNESBURG TO BUY	GOODS AND RETURN
12.252	FROM LADYSMITH TO DURBAN(UMLAZI) FOR CH	JRCH SERVICE AND RETURN
12.253	FROM LADYSMITH TO VRYHEID AND RETURN.	
12.254	FROM LADYSMITH CONVEYING LIMIT HILL LUNCH	HEON MEMBERS TO DURBAN AND RETURN.
12.255	from ladysmith to Newcastle and return	
12.256	from ladysmith to bulwer and return	
12.257	from ladysmith to Johannesburg (Soweto) and return	
12.258	from ladysmith to Durban for picnic direct and return	
12.259	FROM LADYSMITH TO DURBAN AND RETURN	
12.260	FROM LADYSMITH TO JOHANNESBURG FOR CHU	JRCH SERVICE DIRECT AND RETURN
12.261	FROM LADYSMITH TO JOHANNESBURG TO BUY	GOODS AND RETURN
12.262	FROM BERGVILLE TO DURBAN CONVEYING CHU	RCH MEMBERS FOR CHURCH DIRECT AND RETURN
12.263	FROM BERGVILLE TO DURBAN CONVEYING CHU	RCH MEMBERS FOR CHURCH DIRECT AND RETURN
12.264	FROM LADYSMITH TO NEWCASTLE(TOWN) FOR S	SOCCER TOURNAMENT DIRECT AND RETURN
L	1	



Department: Transport Province of KwaZulu-Natal



12.265 FROM LADYSMITH(WATERSMEET) TO JOHANNESBURG(MIDRAND) FOR FAMILY GATHERING AND RETURN 12.266 FROM LADYSMITH NEWCASTLE FOR SOCCER TOURNAMENT AND RETURN 12.267 FROM KLIPRIVER TO GREYTOWN FOR CHURCH DIRECT AND RETURN 12.268 FROM LADYSMITH TO LIMPOPO (VENDA) DIRECT AND RETURN **12.269** [from ladysmith to Durban(kwamashu) for membeso direct and return. 12.270 |ladysmith to limpompo(giyani) for wedding direct and return 12.271 FROM LADYSMITH TO MONDLO FOR WEDDING DIRECT AND RETURN 12.272 [from ladysmith conveying church members to hlabisa and return. 12.273 from ladysmith to newcatle and return. 12.274 FROM LADYSMITH TO BRONKHORSTSPRUITS (ENKANGALA) FOR UMEMBESO DIRECT AND RETURN 12.275 FROM LADYSMITH TO MTUBATUBA FOR CHURCH SERVICE DIRECT AND RETURN 12.276 FROM LADYSMITH TO MPANGENI(KWAMTHETHWA) FOR TRADITIONAL RETIAL DIRECT AND RETURN 12.277 FROM LADYSMITH TO JOHANNESBURG(ALEXANDRA) FOR CHURCH DIRECT AND RETURN 12.278 FROM LADYSMITH TO DURBAN FOR CHURCH DIRECT AND RETURN 12.279 FROM LADYSMITH CONVEYING CHURCH MEMBERS TO ERMELO AND RETURN. 12.280 FROM LADYSMITH TO SECUNDA AND RETURN. 12.281 FROM LADYSMITH TO GREYTOWN DIRECT AND RETURN 12.282 FROM LADYSMITH TO GREYTOWN DIRECT AND RETURN 12.283 FROM LADYSMITH TO GREYTOWN DIRECT AND RETURN 12.284 FROM STEADVILLE IN LADYSMITH TO ERMELO IN MPUMALANGA DIRECT AND RETURN **12.285** from Ladysmith to Johannesburg direct and return. 12.286 FROM WATERSMEET (LADYSMITH) TO MADADENI (NEWCASTLE) DIRECT AND RETURN FROM LADYSMITH TO QWAQWA DIRECT AND RETURN 12.287 12.288 FROM LADYSMTH CONVEYING CHURCH MEMBERS TO MABULELA PHUTHADITJABA (QWAQWA) AND RETURN. 12.289 from ladysmith to Standerton for social event direct and return FROM LADYSMITH TO NEWCASTLE FOR FUNERAL DIRECT AND RETURN 12,290 12.291 FROM LADYSMITH TO JOHANNESBURG FOR WEDDING DIRECT AND RETURN 12.292 FROM LADYSMITH TO EASTERN-CAPE (MOUTHFLETCHER) FOR FUNERAL DIRECT AND RETURN **12.293** from ladysmith to Durban to watch soccer direction 12.294 FROM LADYSMITH TO HARRISMITH FOR CHURCH DIRECT AND RETURN 12.295 from ladysmith to tongaat(town) for wedding direct and return 12.296 FROM LADYSMITH TO EASTERN CAPE (MOUNT-FRERE) FOR FUNERAL DIRECT AND RETURN 12.297 FROM LADYSMITH CONVEYING FAMILY TO NONGOMA DIRECT AND RETURN



Department: Transport Province of KwaZulu-Natal GAZETTE LGKZNG74-2018-JAN

12.298	FROM LADYSMITH TO MOOIRIVER CONVEYING WEDDING TO MOOIRIVER DIRECT AND RETURN.
12.299	FROM KLIPRIVER TO MOOI-RIVER(SADDLE TOUR LODGE) FOR TRIP DIRECT AND RETURN
12.300	from ladysmith to Newcastle for wedding direct and return
12.301	FROM LADYSMITH(ST CHADS) TO NONGOMA(KWAHOLINYOKA) FOR TRADITIONAL WEDDING (MEMBESO) DIRECT AND RETURN
12.302	FROM LADYSMITH TO DURBAN DIRECT AND RETURN.
12.303	FROM LADYSMITH TO NEWCASTLE FOR SOCCER TOURNAMENT DIRECT AND RETURN
12.304	FROM LADYSMITH TO NEWCASTLE(OSIZWENI) FOR SOCCER TOURNAMENT DIRECT AND RETURN
12.305	from ladysmith to port shepstone direct and return.
12.306	FROM LADYSMITH TO JOHANNESBURG DIRECT AND RETURN.
12.307	LADYSMITH TO LIMPOMPO DIRECT AND RETURN.
12.308	from ladysmith(town) conveying commuters for a funeral in Johannesburg(cbd) and return
12.309	FROM LADYSMITH TO BERGVILLE DIRECT AND RETURN.
12.310	FROM LADYSMITH TO DURBAN(KWA-MASHU) FOR CHURCH DIRECT AND RETURN
12.311	ladysmith to Newcastle(ncandu PARK) FOR SCHOOL TRIP DIRECT AND RETURN
12.312	FROM LADYSMITH TO DUNDEE FOR CONCERT DIRECT AND RETURN
12.313	FROM LADYSMITH TO QWAQWA FOR WEDDING DIRECT AND RETURN
12.314	FROM LADYSMITH TO JOHANNESBURG FOR CHURCH DIRECT AND RETURN
12.315	FROM LADYSMITH TO MPANGENI FOR WEDDING DIRECT AND RETURN
12.316	FROM LADYSMITH TO (PORT SHEPSTONE) DIRECT AND RETURN
12.317	FROM LADYSMITH TO PORTSHEPSTONE DIRECT AND RETURN
12.318	FROM LADYSMITH TO MPANGENI FOR WEDDING DIRECT AND RETURN
12.319	FROM LADYSMITH TO MPANGENI FOR WEDDING DIRECT AND RETURN
12.320	FROM LADYSMITH TO DURBAN FOR VACATION DIRECT AND RETURN
12.321	FROM LADYSMITH TO BERGVILLE DIRECT AND RETURN
12.322	FROM LADYSMITH TO BLOEMFONTEIN FOR CHURCH CINFERENCE DIRECT AND RETURN
12.323	FROM LADYSMITH TO BERGVILLE(NATIONAL PARK) FOR YEAR END FUNCTION DIRECT AND RETURN
12.324	FROM LADYSMITH TO BERGVILLE(NATIONAL PARK) FOR YEAR END FUNCTION DIRECT AND RETURN
12.325	FROM LADYSMITH TO JOHANNESBURG(CITY) TO BUY GOODS DIRECT AND RETURN
12.326	FROM LADYSMITH(TOWN) TO DURBAN(CITY) DIRECT AND RETURN
12.327	FROM LADYSMITH TO PIETERMARITZBURG DIRECT AND RETURN.
12.328	FROM LADYSMITH TO DURBAN FOR SOCIAL EVENT DIRECT AND RETURN
12.329	FROM LADYSMITH TO WARMBATHS POLOKWANE PROVINCE AND RETURN TO LADYSMITH
12.330	FROM BERGVILLE TO DURBAN AND RETURN
12.331	FROM MATIWANESKOP IN LADYSMITH TO ALEXANDER IN JOHANNESBURG AND RETURN

	transport Department: Transport	GAZETTE LGKZNG74-2018-JAN
Sin Sister	Province of KwaZulu-Natal	REGION: ALL
12.332	FROM LADYSMITH TO NEWCASTLE AND RETURN	
12.333	FROM LADYSMITH(STEADVILLE) TO UMZIMKHULU CONVEYING FAMILY MEMB EVENT AND RETURN.	BERS FOR TRADITIONAL
12.334	FROM KLIPRIVER TO MPUMALANGA(MBOMBELA STADIUM) CONVEYING SUPF SOCCER DIRECT AND RETURN	PORTS TO WATCH
12.335	from ladysmith to Mafikeng(nw) conveying family members for funeral and return.	
12.336	FROM LADYSMITH(GREEN-POINT) TO JOHANNESBURG(SOWETO) CONVEYING FUNERAL AND RETURN	G FAMILY MEMBERS FOR
12.337	FROM LADYSMITH(NKUTHU) TO EMPANGENI(KWADLANGEZWA) CONVEYING FUNERAL AND RETURNS	FAMILY MEMBERS FOR
12.338	from ladysmith to Johannesburg conveying consumer to buy goods and return	
	16.LADYSMITH TO BERGVILLE INBOUND: FROM LYELL STREET TAXI RANK, TU STREET, ALONG LYELL STREET, TURN LEFT INTO N11, ALONG N11, TURN RIG ALONG R616, TURN LEFT INTO R74, TURN LEFT INTO KINGSWAY STREET, TU STREET, TURN LEFT INTO WEST STREET, ALONG WEST STREET, TURN LEFT RANK IN BERGVILLE OUTBOUND: FROM APPROVED TAXI RANK IN BERGVILLE TURN RIGHT INTO SHAWATT STREET, TURN RIGHT INTO SOUTH STREET, TU STREET, TURN RIGHT INTO R74, TURN RIGHT INTO R616, PROCEED ALONG R R103, TURN LEFT INTO N11, INTO LYELL STREET, TURN RIGHT INTO LYELL ST MPUMALANGA - MATATIELE, 22065P22019O10052040, KZNBRCDBN0000717 ROUTE 6. MPUMALANGA TAXI RANK TO MATATIELE INBOUND FORWARD ORI/ RANK, TURN RIGHT TO MEYIWA ROAD, TURN LEFT TO GEORGEDALE ROAD, PIETERMARITZBURG, TURN OFF TO R56 UMLAAS ROAD ROUTE: RICHMOND, IXOPO, UMZIMKHULU, KOKSTAD TO OFFLOAD. DESTINATION: MATATIELE, MARKET STREET, STATION ROAD, INTO MATATIEL RETURN ORIGIN: MATATIELE TAXI RANK, STATION ROAD, MARKET ROAD, 56 ROUTE: UMLAAS ROAD, CAMPERDOWN, CATO RIDGE GEORGEDALE DESTINATION: MPUMALANGA TAXI RANK TO HAMARSDALE AND ELANGENI MPUMALANGA - HAMMERSDALE, 22065P22065P00052043, KZNBRCDBN000072 ROUTE: UMLAAS ROAD, CAMPERDOWN, CATO RIDGE GEORGEDALE DESTINATION: MPUMALANGA TAXI RANK TO HAMMARSDALE AND ELANGENI INDUS ROUTE: TURN RIGHT P385, RIGHT TURN KELY ROAD, TURN LEFT ANDERSON INDUSTRIES AND RETURN BACK ON THE SAME ROUTE TO ALL UNITS WITHIN (INCLUDING EMALANGENI) MPUMALANGA TAXI RANK ON MEYIWA MAIN ROAD, TURN LEFT ANDERSON INDUSTRIES AND RETURN BACK ON THE SAME ROUTE TO ALL UNITS WITHIN (INCLUDING EMALANGENI) MPUMALANGA - PINETOWN, 22065P2206RK00052046, KZNBRCDBN0000721 ROUTE 8.MPUMALANGA TAXI RANK TO PINETOWN FROM: MPUMALANGA TAX ROAD, TURN LEFT 2011 STREET, TURN RIGHT 74095 STREET, TURN RIGHT P3 M13, PASS EVERTON, MAYTIME STORES, KLOOF, LEFT TURN OLD MAIN ROAD ROAD, LEFT TURN STANFIELD LANE, RIGHT INTO HILL STREET BUS RANK AN SAME ROUTE TO ALL UNITS WITHIN MPUMALANGA.	GHT INTO R616, PROCEED RN RIGHT INTO SOUTH INTO APPROVED TAXI E, INTO HIGH STREET, RN LEFT INTO KINGSWAY R616, TURN LEFT INTO TREET TAXI RANK GIN: MPUMALANGA TAXI JOIN R103, N3 TO LE TAXI RANK OUTBOUND TO UMLAAS ROAD 20 STRIES FROM (ORIGIN): , TURN RIGHT 74095 N ROAD ELANGENI I MPUMALANGA (I RANK ON MEYIWA MAIN 385, TURN RIGHT N3, LEFT D, RIGHT ANDERSON
12.340	LADYSMITH TO NEWCASTLE.	
	INBOUND. FROM LYELL STREET TAXI RANK TURN LEFT INTO QUEEN STREET, TURN INT	O LYELL STREET, TURN
	LEFT INTO CRAWSHAW ROAD, CRAWSHAW ROAD TURN INTO NEWCASTLE R PROCEED ALONG NEWCASTLE ROAD N11 AND TURN LEFT INTO ATTEN STRE KIRKLAND STREET TURN RIGHT INTO NEWCASTLE RANK INTO TERMINUS ST	OAD INTO N11 AND EET AND TURN INTO
	OUTBOUND.	
	FROM NEWCASTLE TAXI RANK IN TERMINUS STREET AND TURN LEFT INTO K RIGHT INTO ATTEN STREET, TURN RIGHT INTO NEWCASTLE ROAD N11. PROU ROAD N11 TURN RIGHT INTO THOMPSON ROAD ALONG THOMPSON ROAD IN DROP AND TURN RIGHT INTO ALFRED STREET AND TURN LEFT INTO CRAWS STREET TAXI RANK.	CEED ALONG NEWCASTLE TO ILLING ROAD AND

		transport Department: Transport Province of KwaZulu-Natal	GAZETTE LGKZNG74-2018-JAN REGION: ALL
12.341	LADYSMI	TH TO GREYTOWN.	
	INBOUND).	
	LEFT INT	ELL STREET TAXI RANK TURN LEFT INTO QUEEN STREET, TURN INT O N11 AND PROCEED ALONG N11 AND INTO R103 AND TURN LEFT IN ID TURN RIGHT INTO BELL STREET, TURN INTO UMHLANGEINI TAXI F	ITO R74 INTO MUDEN
	оитвои	ND.	
	PROCEEI	/IHLANGENI TAXI RANK TURN RIGHT INTO BELL STREET, TURN LEFT D ALONG MUDEN ROAD AND TURN INTO R74 TURN RIGHT INTO R103 N LEFT INTO N11 AND PROCEED ALONG N11, TURN INTO LYELL STR	3 PROCEED ALONG R103
12.342	LADYSMI	TH TO HARRISMITH.	
	INBOUND).	
	TURN RIC TURN LEI ROAD, IN	ELL STREET TAXI RANK, TURN LEFT INTO QUEEN STREET, TURN LE GHT INTO PORT ROAD, OR FROM LYELL STREET TAXI RANK, TURN L FT INTO LYELL STREET, TURN RIGHT INTO KING STREET, ALONG KIN TO HARRISMITH ROAD R103, PROCEED ALONG HARRISMITH ROAD I 03, INTO HARRISMITH TAXI RANK IN MARCLEECHNIA STREET.	EFT INTO QUEEN STREET, NG STREET, INTO PORT
	оитвои	ND.	
	HARRISM	ARRISMITH TAXI RANK IN MARCHECHNIA STREET CORNER, GARVOD 11TH STREET ROAD R103, PROCEED ALONG HARRISMITH ROAD R103 REET, ALONG KING STREET, TURN RIGHT INTO LYELL STREET RANK	3, INTO PORT ROAD, INTO
12.343	MAGISTE	BUKO ON CASUAL TRIPS FROM THE TEACHERS TRAINING COLLEGE RIAL DISTRICT OF KLIPRIVER TO POINTS WITHIN A RADIUS OF 450 (LOMETRES THEREFROM AND RETURN TO THE TEACHERS TRAINING	FOUR HUNDRED AND
12.344	INBOUND).	
		ELL STREET TAXI RANK, TURN LEFT INTO QUEEN STREET, TURN LE FT INTO R103, PROCEED R103 INTO HARDING STREET, TURN LEFT II	
	оитвои	ND.	
	STREET,	TCOURT TAXI RANK, TURN LEFT INTO ALEXANDRA STREET, TURN L INTO R103, PROCEED ALONG R103, TURN LEFT INTO N11, INTO LYE AND TURN RIGHT INTO LYELL STREET TAXI RANK.	
12.345	TURN LEI TURN LEI	ELL STREET TAXI RANK TURN LEFT INTO QUEEN STREET, TURN LEF FT INTO N11 AND PROCEED ALONG N11, TURN RIGHT INTO R616 PR FT INTO WINTERTON ROAD R616 PROCEED AND TURN LEFT INTO R ON TAXI RANK.	OCEED ALONG R616
	TURN RIC	ND: NTERTON TAXI RANK TURN LEFT INTO R74, TURN RIGHT INTO R600 GHT INTO R616 TURN LEFT INTO R103 TURN LEFT INTO N11 AND PRO FO LYELL STREET UNTIL THE TAXI RANK.	

		transport Department: Transport Province of KwaZulu-Natal		GAZETTE LGKZNG74-2018-JAN REGION: ALL
12.346	LADYSMI	TH TO COLENSO.		
	INBOUND			
	ALONG L	ELL STREET TAXI RANK, TURN LE YELL STREET, TURN LEFT INTO N O R74, PROCEED ALONG R74, TU TURN RIGHT INTO COLENSO TAX	11, ALONG N11, INTO R103, PRO RN LEFT INTO RETIEF STREET,	CEED ALONG R103, TURN
	оитвои	ND.		
	RIGHT IN INTO R10	DLENSO TAXI RANK, TURN LEFT II TO RETIEF STREET, TURN RIGHT 3, PROCEED ALONG R103, TURN REET TAXI RANK.	INTO PRETORIUS STREET, TUR	N INTO R74, TURN RIGHT
12.347	LADYSMI	TH TO DUNDEE.		
	INBOUND			
	INTO CRA TURN RIG RIGHT IN	ELL STREET TAXI RANK TURN LE AWSHAW ROAD INTO NEWCASTL GHT INTO R602 ROAD ELANDSLAA TO R68 KARILANDMAN STREET, T AND PROCEED ALONG SMITH ST	E ROAD N11 PROCEED ALONG N AGTE ALONG R602 ROAD TURN F TURN LEFT INTO VICTORIA STRE	IEWCASTLE ROAD N11 AND RIGHT INTO R614 AND TURN ET, TURN LEFT INTO SMITH
	оитвои	ND.		
	INTO VIC TURN LEI NEWCAS ROAD. FI	INDEE TAXI RANK TURN RIGHT IN TORIA STREET R68. VICTORIA S TINTO R614 AND PROCEED ALC TLE ROAD N11 AND PROCEED AL ROM THOMPSON ROAD TURN IN STREET PROCEED ALONG ALFRE XI RANK.	REET R68 TURN RIGHT INTO KA NG R614 TURN LEFT INTO R602 ONG NEWCASTLE ROAD N11 TU O ILLING ROAD AND DROP OFF	ARILANDMAN STREET R68 . TURN LEFT INTO JRN LEFT INTO THOMPSON AND TURN RIGHT INTO



Province of KwaZulu-Natal

Transport

GAZETTE LGKZNG74-2018-JAN

REGION: ALL

12.3	48 I.ADYSMITH TO QWAQWA INBOUND FROM: LYELL STREET TAXI RANK, TURN LEFT INTO QUEEN STREET, TURN LEFT INTO DEATE STREET, INTO HARRISMITH ROAD, TURN LEFT INTO HARRISMITH R103, ALONG HARRISMITH R103 ROAD, INTO R527 PROCEED R527, TURN LEFT INTO MOMLOOT STREET QWAQWA, PROCEED ALONG MAMLOOT STREET INTO PHUTHADITSHABA CORNER MAMDOI STREET AND MOTEBANG STREET TAXI RANK IN QWAQWA OUTBOUND FROM APPROVED TAXI RANK IN PHUTHADITSHABA, CORNER MAMDOI STREET AND MOTEGANG STREET, INTO MAMPOI STREET, TURN RIGHT INTO R527 ROAD, PROCEED ALONG R527 ROAD, INTO MARCKECHNIA STREET, INTO HARRISMITH ROAD R103, PROCEED ALONG R527 ROAD, INTO MARCKECHNIA STREET, INTO HARRISMITH ROAD R103, PROCEED ALONG HARRISMITH R103, INTO PORT ROAD, INTO KING STREET, TURN LEFT INTO LYELL STREET, TURN RIGHT INTO LYELL STREET TAXI RANK MPUMALANGA - PIETERMARITZBURG, 22065P22068T10052032, KZNBRCDBN0000710 ROUTE 1.MPUMALANGA - PIETERMARITZBURG (VIA CHURCH STREET)INBOUND: FROM MPUMALANGA, P385, N3, N3/P338 (UMLAAS ROAD) INTERCHANGE, N3, MARKET ROAD INTERCHANGER, N3, BHAMBATHA (GREYTOWN), CHURCH, MASUKWANA (EAST), BOOM STREET TO BOOM / RETIEF TAXI TERMINAL (KPC0013)OUTBOUND: FROM BOOM / TAXI TERMINAL (KPC0013), BOOM STREET, MASUKWANA STREET (EAST), ECHO ROAD, ORTHMANN, N3, N3/P338 (UMLAAS ROAD), INTERCHANGE, N3, P385ALTERNATIVE - INBOUND(A) P385, N3, P418, CHURCH STREET, VR PLANK SQUARE (CAMPERDOWN TAXI RANK KPX0021, VR PLANK SQUARE, SHEPSTONE, BISHOP, P418, N3 / P338 (UMLAAS ROAD) INTERCHANGE, N3, MARKET ROAD INTERCHANGE, N3, BHAMBATHA (GREYTOWN), CHURCH STREET, MASUKWANA (EAST), BOOMP385, N3, P418, CHURCH STREET, VR PLANK SQUARE (CAMPERDOWN TAXI RANK KPX0021), VR PLANK SQUARE, SHEPSTONE, BISHOP, P418, N3 / P338 (UMLAAS ROAD), INTERCHANGE, N3, MARKET ROAD INTERCHANGE, N3, ARMITAGE, CHATTERTON, BOSHOFF, BOOM STREET, RETIEF STREET, PIETERMARITZ STREET, PINE STREET, BOOM STREET ALTERNATIVE OUTBOUND BOOM STREET, MASUKWANA (EAST), ECHO, ORTHMANN, N3, N3 / P338 (UMLAAS ROAD) INTERCHANGE, P418, CHURCH STREET, VR PLANK SQUARE, SHEPSTONE, BISHOP, P418, N3, P385REST
	OFFLOADING OF PASSENGERS IS PERMITTED. THE LOADING OF PASSENGERS ALONG THIS SECTION
	OF THE ROUTE IS NOT PERMITTED
	MPUMALANGA - CAMPERDOWN, 22065P22065F10052033, KZNBRCDBN0000711
	ROUTE 2.MPUMALANGA CAMPERDOWN INBOUND: FORWARD FROM: MPUMALANGA ROUTE: P385, N3, P418, CHURCH STREET, VR PLANK SQUARE TO: CAMPERDOWN TAXI RANK ADJACENT TO
	CAMPERDOWN STATION (KPC 0021)OUTBOUND: RETURN FROM: CAMPERDOWN TAXI RANK
	ADJACENT TO CAMPERDOWN STATION (KPC0021)ROUTE: VR PL.
12.3	49 WATERSMEET TO LADYSMITH / LYELL STREET TAXI RANK.
	INBOUND.
	FROM APPROVED WATERSMEET TAXI RANK INTO WATERSMEET ROAD, LOAD, HLATHINI LOAD, GCABHANE LOAD, GCIZELA LOAD, PROCEED WITH WATERSMEET ROAD, TO PEACE TOWN, OFF LOAD PASSENGERS AND PROCEED WITH WATERSMEET ROAD, TURN LEFT INTO R103 HARRISMITH ROAD, ALONG HARRISMITH ROAD, TURN LEFT INTO PORT ROAD, ALONG PORT ROAD TURN LEFT INTO KEATE STREET, PROCEED INTO ALEXANDRA STREET, ALONG ALEXANDRA STREET, TURN RIGHT INTO LYELL STREET, ALONG LYELL STREET, TURN LEFT INTO LYELL STREET TAXI RANK.
	OR.
	FROM HARRISMITH ROAD INTO KING STREET ALONG KING STREET, TURN LEFT LYELL STREET, ALONG LYELL STREET, TURN RIGHT INTO LYELL STREET TAXI RANK
	OUTBOUND.
	FROM LYELL STREET TAXI RANK, TURN LEFT INTO QUEEN STREET, LEFT INTO LYELL STREET, ALONG LYELL STREET, TURN RIGHT INTO KING STREET, INTO PORT ROAD, INTO HARRISMITH ROAD, INTO R103, TURN RIGHT INTO WATERSMEET ROAD, PROCEED TO PEACETOWN LOAD, PROCEED INTO WATERSMEET ROAD INTO GCIZELA OFF LOAD AND LOAD INTO GCABHANE OFF LOAD AND LOAD, TO HLATHINI OFFLOAD AND LOAD.
	OR.
	FROM LYELL STREET TAXI RANK, TURN LEFT INTO QUEEN STREET, ALONG QUEEN STREET, TURN LEFT INTO KEAT STREET, TURN RIGHT INTO PORT ROAD INTO HARRISMITH ROAD, INTO R103, TURN RIGHT WATERSMEET ROAD, PROCEED TO PEACE TOWN, LOAD PASSENGERS, PROCEED INTO WATERSMEET ROAD, INTO GCIZELA, OFF LOAD AND LOAD PASSENGERS INTO GCABHANE OFF LOAD AND LOAD PASSENGERS TO HEATHING OFF LOAD AND LOAD PASSENGERS.

AND LOAD PASSENGERS TO HLATHINI OFF LOAD AND LOAD PASSENGERS.



Province of KwaZulu-Natal

Transport



12.350 FROM APPROVED TAXI RANK IN MATHONDWANE TAXI RANK TO STATION POINT IN NGOGO THROUGH DRIEFONTEIN ROAD D837, FROM NGOGO ALONG DRIEFONTEIN ROAD, D837, TURN OFF RANJIESVLAKTE, LOAD AND OFF LOAD, ALONG DRIEFONTEIN ROAD D837 GUDLINTABN TURN OFF LOAD AND OFFLOAD ALONG DRIEFONTEIN ROAD, TURN LEFT INTO WATERSHED AND BALDASKRAAL, LOAD AND OFF LOAD AND BACK TO DRIEFONTEIN ROAD D837, ALONG DRIEFONTEIN ROAD D837, INTO DOORNHOEK, TURN OFF LOAD AND OFF LOAD ALONG DRIEFONTEIN ROAD D837 MTATENI, TURN OFF, LOAD AND OFF LOAD, ALONG DRIEFONTEIN ROAD, D837 NTSHALINSTHALI, TURN OFF, LOAD AND OFF LOAD, ALONG DRIEFONTEIN ROAD, D837, TURN INTO NEWCASTLE ROAD N11, TURN LEFT INTO THOMPSON ROAD, ALONG THOMPSON ROAD INTO ILLING ROAD, OFF LOAD AND TURN RIGHT INTO ALFRED STREET, TURN LEFT INTO CRAWSHAW ROAD INTO LYELL STREET AND TURN LEFT INTO LYELL STREET TAXI RANK. ALTERNATIVELY FROM ALFRED STREET TURN LEFT INTO MURCHISON STREET, TURN LEFT INTO KING STREET, TURN LEFT INTO LYELL STREET, TURN RIGHT INTO LYELL STREET TAXI RANK, AND BACK TO ILLING ROAD FROM ILLING ROAD TAXI RANK TURN LEFT INTO ILLING ROAD, TURN RIGHT INTO ALFRED STREET ALONG ALFRED STREET TURN RIGHT INTO NEWCASTLE ROAD, ALTERNATIVELY FROM ILLING ROAD TAXI RANK TURN RIGHT INTO ILLING ROAD INTO THOMPSON ROAD, TURN RIGHT INTO NEWCASTLE ROAD N11, TURN LEFT INTO DRIEFONTEIN D837 ROAD ALONG DRIEFONTEIN ROAD INTO NTSHALINTSHALI TURN OFF AND LOAD AND OFFLOAD INTO MTATCNI TURN OFF LOAD AND OFFLOAD, ALONG DRIEFONTEIN ROAD D837 TO DOORNHOEK TURN OFF LOAD AND OFFLOAD, ALONG DRIEFONTEIN ROAD TURN RIGHT INTO WATERSHED AND BALDASKRAAL LOAD AND OFFLOAD BACK TO DRIEFONTEIN ROAD, TURN RIGHT INTO DRIEFONTEIN ROAD AND TURN OFF TO GUDLINTABA LOAD AND OFFLOAD, DRIEFORNTEIN ROAD, RANJIESVLAKTE TURN OFF LOAD AND OFFLOAD INTO NGOGO BACK TO MATHONDWANE TAXI RANK AS PER FORWARD ROUTE. LADYSMITH TO JOHANNESBURG: 12.351 FROM LADYSMITH, ALEXANDRA STREET, VIA FORBES STREET, QUEEN STREET, LYELL STREET, KING STREET, PORT STREET, R103 TO N3, VIA HARRISMITH, WARDEN, VILLIERS, HEIDELBERG, DROP AT VOSLOORUS TO JOHANNESBURG, VIA M2 WEST TO HARROW ROAD, COMMISSIONER STREET, RISSIK STREET TO PARK CITY WHERE DROP AND RETURNED TO THE SAME ROUTE BACK TO LADYSMITH. LADYSMITH TO DURBAN 12.352 INBOUND: FROM LYELL STREET TAXI RANK TURN LEFT INTO QUEEN STREET, TURN INTO LYELL STREET, TURN INTO N11 AND INTO R103 AND PROCEED ALONG R103 TURN LEFT INTO N3 AND PROCEED ALONG AND TURN LEFT INTO PINETOWN OLD MAIN ROAD, TURN INTO CROMPTON ROAD AND DROP OFF ALONG CROMPTON ROAD BACK INTO N3 PROCEED ALONG N3 INTO OLD DUTCH ROAD TURN INTO ALICE STREET TURN LEFT INTO UMNGENI ROAD AND PROCEED AND TURN LEFT INTO OSBORNE STREET TAXI RANK. OUTBOUND: FROM OSBORNE STREET TAXI RANK TURN LEFT INTO FIRST AVENUE AND JOIN EPSOME ROAD INTO UMNGENI ROAD AND TURN RIGHT INTO LEOPOLD STREET, JOIN N3 AND PROCEED ALONG N3 AND TURN RIGHT INTO N11 TURN INTO LYELL STREET TAXI RANK. 12.353 EZAKHENI E SECTION TO LADYSMITH/LYELL STREET TAXI RANK. INBOUND. FROM APPROVED TAXI RANK AT SECTION E SUPERMARKET, CHIEF LUTHULI STREET TURN RIGHT INTO MOSES MABIDA STREET, TURN LEFT INTO P333 ROAD, TURN RIGHT INTO PIETERS ROAD, TURN LEFT TO HELPMEKAAR ROAD, DANSKRAAL LOAD AND OFFLOAD, PROCEED TO HELPMEKAAR ROAD, TURN LEFT INTO NEWCASTLE ROAD AND TURN LEFT INTO THOMPSON ROAD, ILLING ROAD LOAD AND OFF LOAD, TURN RIGHT INTO ALFRED STREET, TURN LEFT INTO CRAWSHAW ROAD INTO LYELL STREET TURN LEFT INTO LYELL STREET, ALTERNATIVELY, PROCEED ALONG ALFRED STREET TURN LEFT INTO MURCHISON STREET OFF LOAD ALONG MURCHISON AND TURN LEFT INTO KING STEED AND LEFT INTO LYELL STREET AND TURN RIGHT INTO LYELL STREET TAXI RANK. OUTBOUND. FROM ILLING ROAD TAXI RANK, TURN RIGHT INTO ALFRED STREET, TURN RIGHT INTO NEWCASTLE ROAD N11, TURN LEFT INTO DRIEFONTEIN ROAD, TURN LEFT INTO D287 ROAD ALONG D287 OFFLOAD AND LOAD. TURN LEFT OR RIGHT INTO ESIDAKENI BURFORD TAXI RANK.

NB: LOAD AND OFFLOAD AT APPROVED AREAS ONLY.

		transport Department:	GAZETTE
		Transport Province of KwaZulu-Natal	LGKZNG74-2018-JAN REGION: ALL
12.354	ezakhen	II E SECTION TO PIETERS INDUSTRIAL AREA.	
	INBOUND		
	FROM SE ALONG M	CTION E SUPERMARKET, CHIEF LUTHULI STREET TURN LEFT INTO M OSES MABIDA STREET, ALONG MOSES MADIBA, TURN RIGHT INTO R HOLIHLANHLA INTO PIETERS INDUSTRIAL AREA.	
	OR		
	STREET, A	CTION E SUPERMARKET, CHIEF ALBERT LUTHULI STREET, TURN RIG ALONG MOSES MADIBA STREET, TURN LEFT INTO P333 ROAD, ALON INDUSTRIAL AREA.	
12.355	MATIWAN	IESKOP TO LADYSMITH / ILLING ROAD TAXI RANK.	
	INBOUND		
	D498 ROA ROAD N1 ² N11 NEW NEWCAS	YISI SCHOOL MATIWANESKOP TAXI RANK, TURN LEFT OR RIGHT INT AD INTO COLLINGSPASS ROAD, ALONG COLLINGS PASS ROAD TURN 1, ALONG N11 ROAD TURN OFF ELANDSLAAGTE, LOAD AND OFF LOA CASLTLE ROAD AND TURN OFF AT MATIWANE STATION, LOAD AND C TLE ROAD. TURN OFF ENDAKANE LOAD AND OFF LOAD AND PROCEE D TURN LEFT INTO THOMPSON ROAD AND TURN INTO ILLING ROAD	LEFT INTO NÉWCASTLE D AND PROCEED WITH DFF LOAD ALONG ED WITH NEWCASTLE
	ALTERNA	TIVE.	
		ING ROAD TURN RIGHT INTO ALFRED STREET, PROCEED AND TURN D TURN INTO LYELL STREET TAXI RANK.	LEFT INTO CRAWSAW
	OUTBOUN	ND.	
	NEWCAS ROAD AN WITH NEW AND TURI	ING ROAD TAXI RANK TURN RIGHT INTO ALFRED STREET PROCEED TLE ROAD. ALTERNATIVELY, FROM ILLING ROAD TAXI RANK TURN R D TURN RIGHT INTO NEWCASTLE ROAD, OFF LOAD AND LOAD AT EN WCASTLE ROAD INTO MATIWANE STATION OFFLOAD AND LOAD ALOI N LEFT INTO COLLINGS PASS ROAD AND TURN LEFT INTO D498 ROA DNG D498 AND TURN LEFT INTO VEYISI SCHOOL, MATICANESKOP TA	IGHT INTO THOMPSON IDAKANE AND PROCEED NG NEWCASTLE ROAD D AND OFFLOAD AND
12.356	ROSBOOI	M TO LADYSMITH / LYLEE STREET TAXI RANK.	
	INBOUND		
	AND TURI	ROSBOOM TAXI RANK D367 INTO SKIETDRIEFT ROAD OR PROCEED AN LEFT INTO R103 OFFLOAD AND LOAD OR ALONG SKIETDRIFT OFFL POORT, TURN INTO R103 AND TURN RIGHT INTO N11 AND TURN INTO	OAD AND LOAD, TURN
	INBOUND		
		INSIMBINI TAXI RANK IN ROSBOOM GOODHOPE D367 TURN LEFT INT D TURN RIGHT INTO N11 INTO LYELL STREET TAXI RANK.	O R103 OFFLOAD AND
	OUTBOUN	ND.	
	STREET II TURN INT RIGHT IN	LYELL STREET TAXI RANK TURN LEFT INTO QUEEN STREET AND TUR NTO N11 AND TURN LEFT INTO R103 ROAD AND TURN RIGHT INTO SI O KIPOORT, OFFLOAD AND LOAD ALONG KLIPOORT AND TURN INTO TO ROSBOOM TAXI RANK. ALTERNATIVELY, FROM R103 ROAD TURN AND LOAD THEN PROCEED INTO INSIMBINI TAXI RANK, GOOD HOPE	KIETDRIFT ROAD AND D367 ROAD AND TURN I RIGHT INTO D367

	transport Department: Transport Province of KwaZulu-Natal	GAZETTE LGKZNG74-2018-JAN REGION: ALL
12.357	BLUE BANK TO LADYSMITH /LYELL STREET TAXI RANK.	
	INBOUND.	
	A. FROM BLUE BANK STORE TAXI RANK, INTO P187 ROAD, OFF LOAD AND LC LOAD AND LOAD INTO LYELL STREET TAXI RANK.	DAD, TURN INTO N11 OFF
	OUTBOUND.	
	A. FROM LYELL STREET TAXI RANK TURN LEFT INTO QUEEN STREET, LEFT II INTO N11 AND TURN INTO P187 ROAD AND INTO BLUE BANK STORE TAXI RAI	
	INBOUND.	
	B. FROM BLUE BANK STORE TAXI RANK TURN INTO P187, OFF LOAD AND LO/ HARRISMITH ROAD R103 TURN LEFT INTO PORT ROAD TURN INTO KING STR LYELL STREET TAXI RANK.	
	OUTBOUND.	
	B. FROM LYELL STREET TAXI RANK TURN LEFT INTO QUEEN STREET AND TU STREET, TURN LEFT INTO PORT ROAD. ALTERNATIVELY FROM LYELL STREE INT QUEEN STREET, TURN LEFT INTO LYELL STREET, RIGHT INTO KING STRI ROAD AND RIGHT ITO HARRISMITH ROAD R103, TURN LEFT INTO P187 ROAD BANK TAXI RANK.	T TAXI RANK, TURN LEFT EET AND TURN INTO PORT
12.358	UMBULWANE TO LADYSMITH / LYELL STREET TAXI RANK	
	INBOUND FROM TSAKANE TAXI RANK COMMUNITY HALL, TURN RIGHT INTO TSAKANE I MADIBA ROAD INTO CEMETRY ROAD, TURN LEFT INTO ILLING ROAD, OFFLO/ INTO ALFRED STREET, TURN LEFT INTO CRAWSHAW ROAD AND TURN INTO	AD AND LOAD AND TURN
	ALTERNATIVELY, FROM ALFRED STREET TURN LEFT INTO MURCHISON STR KING STREET TURN INTO LYELL STREET TAXI RANK.	EET, TURN LEFT INTO
	OUTBOUND FROM TSAKANE TAXI RANK COMMUNITY HALL, TURN LEFT INTO TSAKANE R PIETERS, TURN LEFT INTO WESTERN GATE INDUSTRIAL AREA IN PIETERS, T STREET, TURN RIGHT INTO PIETERS TAXI RANK.	
	ALTERNATIVELY, FROM PIETERS ROAD TURN LEFT INTO P333 ROAD, TURN INDISTRIAL AREAS IN PIETERS, TURN LEFT INTO BLUE STREET, TURN LEFT I RANK.	



Province of KwaZulu-Natal

Transport

GAZETTE LGKZNG74-2018-JAN REGION: ALL

12.359 31. ACACIAVALE TO LADYSMITH VIA LYELL STREET TAXI RANK.

INBOUND.

FROM APPROVED TAXI RANK IN CENTENARY ROAD, TURN RIGHT INTO JUPITER, TURN RIGHT INTO BEGONIA ROAD, TURN LEFT INTO MARULA ROAD, TURN LEFT INTO MARUTH, TURN LEFT INTO CIRCLE NDOMBA, TURN LEFT MARUTH, TURN LEFT ELM PLACE, THEN LEFT INTO CENTENARY ROAD, INTO LUPIN AVENUES, TURN LEFT TO WILLOW DRIVE RIGHT INTO PROTEA DRIVE, TURN LEFT INTO DLANTUS CRESCENT, TURN LEFT INTO PROTEA DRIVE, TURN LEFT INTO CLEOME DRIVE, RIGHT INTO CELOSIA CRESCENT, TURN LEFT INTO CLEOME DRIVE, TURN RIGHT INTO PROTEA DRIVE, LEFT INTO AZALEA DRIVE, TURN RIGHT INTO JANTHA STREET, TURN LEFT INTO KHANDAHAR AVENUE, RIGHT INTO CALCUTTA, TURN LEFT INTO DEHLI ROAD, INTO ROSE PARK THROUGHT DEHLI ROAD RIGHT INTO NEHRU ROAD, TURN LEFT INTO SIMLA ROAD, TURN RIGHT INTO GOA ROAD, TURN RIGHT INTO KHANDAHAR AVENUE, TURN RIGHT INTO RIZA AVENUE, TURN LEFT INTO SIMLA ROAD, TURN LEFT INTO KHANDAHAR AVENUE, TURN RIGHT INTO AGRA ROAD, INTO HIGHLAND ROAD, INTO BURMA ROAD, TURN RIGHT INTO QUALITY STREET, TURN LEFT INTO LEOPARD ROAD, TURN RIGHT INTO KHANDAHAR AVENUE OVER SHEPSTONE BRIDGE, INTO QUEEN STREET, TURN LEFT INTO APPROVED TAXI RANK IN LYELL STREET.

OUTBOUND.

FROM LYELL STREET TAXI RANK, TURN RIGHT INTO QUEEN STREET OVER SHEPSTONE BRIDGE, TURN LEFT INTO KHANDAHAR AVENUE, TURN RIGHT INTO LEONARD ROAD, TURN LEFT INTO QUALITY STREET INTO BURMA ROAD, INTO HIGHLAND ROAD, TURN LEFT INTO AGRA ROAD, TURN RIGHT INTO KHANDAHAR AVENUE, TURN RIGHT INTO SIMLA ROAD, TURN LEFT INTO RIZA AVENUE, TURN LEFT INTO MOSQUE ROAD, TURN LEFT INTO GOA ROAD, RIGHT INTO SIMLA ROAD, LEFT INTO NEHRU ROAD, THROUGH DEHLI ROAD, INTO ROSE PARK, RIGHT INTO DEHLI ROAD, LEFT INTO CALCUTTA, RIGHT INTO KHANDAHAR AVENUE, LEFT INTO JANTHA STREET, RIGHT INTO AZALEA DRIVE, LEFT INTO PROTEA DRIVE, RIGHT INTO CLEOME DRIVE, LEFT INTO CELOSIA CRESCENT, RIGHT INTO CLEOME DRIVE, RIGHT INTO PROTEA DRIVE, RIGHT INTO DLANTUS CRESCENT, LEFT INTO PROTEA DRIVE, RIGHT INTO WILLOW DRIVE INTO LUPIN AVENUE, INTO CENTENARY ROAD, RIGHT INTO BLM PLACE, RIGHT LEFT INTO MARUTH, THEN CIRCLE NDOMBA, RIGHT INTO MARUTH, RIGHT INTO MARULA ROAD, LEFT INTO BEGONIA ROAD, LEFT INTO JUNIPER INTO CENTENARY ROAD TAXI RANK IN ACACIAVALE.

12.360 FROM LYELL STREET TAXI RANK, TURN LEFT INTO QUEEN STREET, TURN LEFT INTO LYELL STREET, ALONG LYELL STREET, TURN LEFT INTO N11, INTO R103, PROCEED ALONG R103, TURN LEFT INTO N3, PROCEED ALONG N3, TURN RIGHT INTO CHURCH STREET, TURN RIGHT INTO EAST STREET, TURN LEFT INTO BOOM STREET, LEFT INTO RETIEF STREET, TURN RIGHT INTO PIETERMARITZ STREET, TURN LEFT INTO BOSHOFF STREET, TURN RIGHT INTO CHURCH STREET, TURN RIGHT INTO OTTO LANE, TURN LEFT INTO PIETERMARITZ STREET, TURN LEFT INTO PINE STREET TAXI RANK

OUTBOUND:

FROM PINE STREET TAXI RANK, TURN LEFT INTO CHURCH STREET, TURN LEFT INTO WEST STREET, TURN RIGHT INTO VICTORIA STREET, TURN LEFT INTO BOSHOFF STREET, INTO THE CIRCLE, PROCEED ALONG, TURN LEFT INTO N3 FREEWAY, PROCEED ALONG N3 FREEWAY, TURN LEFT INTO COLENSO, OFF JOIN R103, PROCEED ALONG N11, INTO LYELL STREET, ALONG LYELL STREET, TURN RIGHT INTO LYELL STREET TAXI RANK

		transport Department: Transport Province of KwaZulu-Natal		GAZETTE LGKZNG74-2018-JAN REGION: ALL
12.361	LUSITANI	A TO LADYSMITH / LYELL STREE	T TAXI RANK.	
	INBOUND			
	PASS RO. ROAD N1 NEWCAS AND TUR INTO THC STREET,	AD TO MATIWANESKOP, LOAD A 1, TURN OFF ELANDSLAAGTE RO TLE ROAD N11, TURN OFF MATIV N OFF ENDAKANE LOAD AND OF MPSON ROAD INTO ILLING LOAN	P39/1 ALONG P39/ ROAD TURN LEF ND OFF LOAD PASSENGERS, TURN DAD, LOAD AND OFF LOAD PASSEN VANESKOP LOAD AND OFF LOAD P. F LOAD PASSENGERS AND PROCE D AND OFF LOAD PASSENGERS, TU LYELL STREET, TURN LEFT INTO LY	I RIGHT INTO NEWCASTLE GERS, PROCEED BY ASSENGERS, PROCEED ED BY N11, TURN LEFT IRN RIGHT INTO ALFRED
	OUTBOUI	ND.		
	ROAD N1 ROAD, TU PROCEEI OFF, LOA LOAD ANI MATIWAN	1 OR FROM ILLING ROAD TAXI R IRN RIGHT INTO NEWCASTLE RC D , LOAD AND OFF LOAD PROCE D AND OFF LOAD, PROCEED BY D OFF LOAD PASSENGERS, TUR	GHT INTO ALFRED STREET, TURN R ANK, TURN RIGHT INTO ILLING ROA DAD N11, TURN OFF ENDAKANE LOA ED BY NEWCASTLE ROAD N11 TO A NEWCASTLE ROAD N11 TO ELAND N LEFT INTO COLLINGS PASS ROAI URN RIGHT INTO P39/1 ROAD INTO	ND, INTO THOMPSON AD AND OFF LOAD MATIWANE STATION, TURN SLAAGTE, TURN OFF, D P263, VIA
12.362	JONONOS	SKOP TO LADYSMITH / ILLING RO	DAD TAXI RANK.	
	INBOUND			
	TURN RIG ALONG N PASSENG PASSENG LOAD ANI ALONG C	GHT INTO NEWCASTLE N11, ELAI EWCASTLE ROAD N11, TO MATIN GERS, ALONG NEWCASTLE ROAD GERS ALONG NEWCASTLE ROAD D OFF LOAD, TURN RIGHT INTO 2	SKOP HALL TAXI RANK, PROCEED N NDSLAAGTE, TURN LOAD AND OFF VANE STATION, TURN OFF, LOAD A O N11, ENDAKANE TURN OFF, LOAD N11, TURN LEFT INTO THOMPSON ALFRED STREET, TURN LEFT INTO REET, TURN LEFT INTO LYELL STR R FORWARD ROUTE.	LOAD PASSENGERS, ND OFF LOAD AND OFF LOAD ROAD, INTO ILLING ROAD, CRAWSHAW ROAD,
	OUTBOU	ND.		
	ALONG A RANK, TU NEWCAS ⁻ ROAD N1 ELANDSL	LFRED STREET, TURN RIGHT IN RN INTO ILLING ROAD, INTO THO TLE ROAD, N11 ENDAKANE, TUR 1, MATIWANE STATION, TURN OI	T INTO ILLING ROAD, TURN RIGHT TO NEWCASTLE ROAD, N11 OR FRO DMPSON ROAD, TURN RIGHT INTO N OFF, LOAD AND OFF LOAD PROC FF, LOAD AND OFF LOAD ALONG NE FF LOAD TURN LEFT INTO JONONO IK.	DM ILLING ROAD TAXI NEWCASTLE, ALONG EED WITH NEWCASTLE EWCASTLE ROAD,
12.363	LADYSMI	TH TO WEENEN.		
	INBOUND			
	ALONG L	YELL STREET, TURN LEFT INTO D O R74, PROCEED ALONG R74, TU	EFT INTO QUEEN STREET, TURN LE N11, ALONG N11, INTO R103, PROCI JRN LEFT INTO ANDRIES PRETORIL ALLEY STREET TAXI RANK IN WEEN	EED ALONG R103, TURN JS STREET, TURN LEFT
	OUTBOUI	ND.		
	ANDRIES PROCEEI	PRETORIOUS STREET, TURN RI	REET, TURN LEFT INTO BOSHOFF S GHT INTO R74, PROCEED AND TUR 11, INTO LYELL STREET, TURN EIGH	N RIGHT INTO R103,

		transport		GAZETTE
22		Department:		LGKZNG74-2018-JAN
		Transport Province of KwaZulu-Natal		REGION: ALL
1				
12.364	30.WASBA	NK TO LADYSMITH / ILLING RC	AD TAXI RANK.	
	INBOUND			
	TURN LEF MATIWAN N11, ENDA TURN LEF	T INTO NEWCASTLE N11, LOAE E STATION TURN OFF, LOAD AI AKANE TURN OFF, LOAD AND C) AND OFF LOAD PASSENGER ND OFF LOAD PASSENGERS, NFF LOAD PASSENGERS, TUR O LYELL STREET, TURN LEFT	D, TURN LEFT INTO R602 ROAD, RS AT APPROVED AREAS, INTO PROCEED BY NEWCASTLE ROAD N RIGHT INTO ALFRED STREET, INTO LYELL STREET TAXI RANK
	OUTBOUN	ID.		
	TURN RIG ROAD INT LOAD ANI	NG ROAD TAXI RANK, TURN LE HT INTO NEWCASTLE ROAD N O THOMPSON ROAD, TURN RIG O OFF LOAD PASSENGERS ALC BANK TAXI RANK.	1 OR FROM ILLING ROAD TAX	XI RANK TURN RIGHT INTO ILLING , N11 TURN RIGHT INTO R602,
12.365	CREAMIN	TO LADYSMITH / ILLING ROAD	TAXI RANK.	
	INBOUND			
	ROAD N1 ² PASSENG	EAMINI TAXI RANK IN D45 LEFT I, TURN LEFT INTO THOMPSON ERS, TURN LEFT INTO CRAWS AXI RANK OPPOSITE OK BAZA/	ROAD, INTO ILLING ROAD, LO HAW ROAD, INTO LYELL STRE	DAD AND OFF LOAD EET, TURN LEFT INTO LYELL
	OUTBOUN	ID.		
	PROCEED	NG ROAD TAXI RANK, TURN LE BY ALFRED STREET, TURN RI K, TURN RIGHT INTO ILLING RC I, PROCEED AND TURN LEFT IN	GHT INTO NEWCASTLE ROAD AD, INTO THOMPSON ROAD,	, N11 OR FROM ILLING ROAD TURN RIGHT INTO NEWCASTLE
12.366	LYELL ST	REET TO PROVINCIAL HOSPITA	L.	
	INBOUND			
	TURN RIG LEFT INTO PORT RO	HT INTO PORT ROAD, OR FROI O QUEEN STREET, TURN LEFT I	M LYELL STREET, TURN LEFT NTO LYELL STREET, TURN RI	
	OR			
		RT ROAD INTO HARRISMITH RO I ROAD, RIGHT INTO PROVINCI	,	AL ROAD TURN LEFT INTO
	OUTBOUN	ID.		
	CARBINE MALCOLM STREET,	TURN LEFT INTO LYELL STREE	R PROVINCIAL HOSPITAL TAX TURN RIGHT INTO HARRISMI I, TURN RIGHT INTO LYELL ST	I RANK, TURN LEFT INTO TH INTO PORT ROAD INTO KING TREET TAXI RANK IN LADYSMITH.
12.367	-	PRIVER TAXI RANK TO POINTS JP OR SETTING DOWN OF PAS		WAZULU-NATAL ONLY. NO

CONTINUES ON PAGE 130 - PART 2

This gazette is also available free online at www.gpwonline.co.za



KwaZulu-Natal Province KwaZulu-Natal Provinsie

ISIFUNDAZWE SAKWAZULU-NATALI

Provincial Gazette • Provinsiale Koerant • Igazethi Yesifundazwe


(Registered at the post office as a newspaper) • (As 'n nuusblad by die poskantoor geregistreer) (Irejistiwee njengephephandaba eposihhovisi)

PIETERMARITZBURG

Vol. 12

15 FEBRUARY 2018 15 FEBRUARIE 2018 15 KUNHLOLANJA 2018 No. 1926

PART2 OF 2



	transport Department: Transport Province of KwaZulu-Natal	GAZETTE LGKZNG74-2018-JAN REGION: ALL
12.368 CONDI	ITIONS/RESTRICTIONS	
	ENGERS MAY BE PICKED UP AND/OR SET DOWN ONLY WHICH SHALL EXCLUDE BUS STOPS.	AT DESIGNATED TAXI RANK OR TAXI
MAY B	E INBOUND TRIP TO DURBAN, NEWCASTLE, DUNDEE, E PICKED UP ENROUTE FROM LEAVING THE MAGISTE NATION RANK.	
	E RETURN TRIP TO KKLIPRIVER, NO PASSENGERS MA STERIAL DISTRICT OF KLIPRIVER.	AY BE SET DOWN UNTIL REACHING THE
	OR RANKING ON PRIVATE PROPERTY IS NOT PERMI ORD, A COPY OF WHICH MUST BE SUPPLIED TO THE I CE.	
AS CO PASSE	OUT HAVING ENTERED INTO AN AGREEMENT WITH OTI NTEMPLATED BY SECTION 88 (2) (B) OF ACT 22 OF 200 ENGERS ON SUCH ROUTE IS NOT PERMITTED. A COPY LIED TO THE BOARD.	00, THE PICKING UP OR SETTING DOWN OF
IN THE	NKS, WHETHER ON -STREET OR OFF-STREET, ONLY T E DEMARCATED AREA MAY OCCUPY THE RANK, EXCES NATED HOLDING AREAS.	
	PERMITS OR LETTERS OF AUTHORITY MUST BE PROD PRAL ARREARS, IN PARTICULAR MAJOR TOWNS AND (
HAS B SHOUI DUE T THE B	LLOCATION OF ANY ROUTE OR PORTION OF A ROUTE EEN APPROVED AND ALLOCATED IN GOOD FAITH AND LD IT TRANSPIRE THAT THE ROUTE OR PORTION THEF O IT HAVING BEEN APPROVED BASED ON INCORRECT OARD OR AS A RESULT OF AN ERROR. IN SUCH INSTA RNED TO THE BOARD FOR CORRECTION.	O THAT SUCH ROUTE WILL BE INVALID REOF WILL, OR HAS CAUSED CONFLICT OR FALSE INFORMATION SUPPLIED TO
THE VI	EHICLE MUST BE COVERED BY MOTOR VEHICLE INSU ANCE.	RANCE AS WELL AS PERSONAL LIABILITY
H	ADS TO LADYSMITH/LYELL STREET TAXI RANK	
DANSH ALONO ROAD STREE	ND: ST CHADS BUS TERMINUS,ALONG ST.CHADS ROAD T KRAAL LOAD AND OFFLOAD ALONG HELPMEKAAR ROA S NEWCASTLE ROAD TURN LEFT INTO THOMPSON RO LOAD AND OFFLOAD,ALONG ILLING ROAD TURN RIGH T TURN LEFT INTO CRAWSHAW ROAD INTO LYELL ST YELL STREET TAXI RANK.	AD TURN LEFT INTO NEWCASTLE ROAD AD,ALONG THOMPSON ROAD INTO ILLING IT INTO ALFRED STREET ALONG ALFRED
RIGHT ROAD,	DUND: LYELL STREET TAXI RANK,TURN LEFT INTO QUEEN S INTO LYELL STREET,ALONG LYELL STREET INTO CRA ALONG NEWCASTLE ROAD TURN RIGHT INTO HELPME RIGHT INTO ST.CHADS ROAD OFFLOAD AND LOAD INT	WSHAW ROAD INTO NEWCASTLE EKAAR ROAD ALONG HELPMEKAAR ROAD

	transport Department: Transport Province of KwaZulu-Natal	GAZETTE LGKZNG74-2018-JAN REGION: ALL
12.370	35. EZAKHENI TO LADYSMITH/LYELL STREET TAXI RANK ROUTE ONE A INBOUND: FROM EZAKHENI TAXI RANK AT SHAKA STREET, ALONG SHAKA S LOAD AND OFFLOAD, ALONG P325 TURN LEFT INTO HELPMEKAAR ROAD LOAD DANSKRAAL LOAD AND OFFLOAD, ALONG HELPMEKAAR ROAD TURN LEFT INT ROAD, TURN LEFT INTO THOMPSON ROAD INTO ILLING ROAD LOAD AND OFFL ROAD TURN RIGHT INTO ALFRED STREET TURN LEFT INTO CRAWSHAW ROAD STREET, TURNRIGHT INTO LYELL STREET TAXI RANK.OR PROCEED ALONG AL LEFT INTO MURCHISON STREET OFFLOAD ALONG MURCHISON TURN LEFT IN LEFT INTO LYELL STREET AND TURN RIGHT INTO LYELL STREET TAXI RANK.) AND OFFLOAD INTO TO NEWCASTLE OAD ALONG ILLING D INTO LYEEL .FRED STREET,TURN
	B. OUTBOUND: FROM LYELL STREET TAXI RANK TURN LEFT INTO QUEEN STF LYELL STREET ALONG LYEEL STREET INTO CRASHSHAW ROAD ALONG CRAW NEWCASTLE ROAD ALONG NEWCASTLE ROAD TURN RIGHT INTO HELPMEKAA HELPMEKAAR ROAD TURN RIGHT INTO P323 ROAD ALONG P325 ROAD TURN I STREET IN EZAKHENI TAXI RANK	VSHAW ROAD INTO AR ROAD ALONG
	.ROUTE TWO A. INBOUND : FROM EZAKHENI D SECTION BUS TERMINUS STIMELA ROAD ALO TURN LEFT INTO P333 TURN LEFT INTO EZAKHENI INDUSTRIAL AREA(PIETERS	
	B. OUTBOUND:USE THE SAME ROUTE AS PER FORWARD ROUTE.	
12.371	QINISA TO LADYSMITH/LYELL STREET TAXI RANK.	
	INBOUND.	
	FROM QINISA TAXI RANK ,ALONG QINISA ROAD INTO PIETERS INDUSTRIAL AR OFFLOAD PASSENGERS AND PROCEED ALONG QINISA ROAD TURN RIGHT IN ALONG PIETERS ROAD TURN LEFT INTO HELPMEKAAR ROAD,ALONG HELPME INTO NEWCASTLE N11 ALONG NEWCASTLE ROAD N11 TURN LEFT INTO THOM ROAD OFFLOAD ALONG ILLING ROAD TURN RIGHT INTO ALFRED STREET ALC TURN LEFT INTO CRAWSHAW ROAD ALONG CRAWSHAW ROAD INTO LYELL S STREET TURN LEFT INTO LYELL STREET TAXI RANK.	TO PIETERS ROAD KAAR ROAD TURN LEFT IPSON ROAD INTO ILLING ING ALFRED STREET
	OR	
	FROM ALFRED STREET TURN LEFT INTO MURCHISON STREET ALONG MURCH LEFT INTO KING STREET,ALONG KING STREET TURN LEFT INTO LYELL STREE TURN RIGHT INTO LYELL STREET TAXI RANK.	
	OUTBOUND.	
	FROM LYELL STREET TAXI RANK TURN LEFT INTO QUEEN STREET ALONG QU RIGHT INTO LYELL STREET INTO CRAWSHAW ROAD ALONG CRAWSHAW ROA ROAD N11 ALONG NEWCASTLE N11 TURN RIGHT INTO HELPMEKAAR ROAD AL ROAD TURN RIGHT INTO PIETERS ROAD ALONG PIETERS ROAD TURN LEFT IN QINISA ROAD INTO QINISA TAXI RANK.	D INTO NEWCASTLE LONG HELPMEKAAR
12.372	WESELNEK TO LADYSMITH/ILLING ROAD TAXI RANK.	
	INBOUND	
	FROM WESELSNEK STATION TAXI RANK WESELSNEK ROAD TURN LEFT INTO INTO NEWCASTLE ROAD N11 TURN LEFT INTO THOMPSON ROAD INTO ILLING ILLING ROAD TAXI RANK.	
	OUTBOUND.	
	FROM ILLING ROAD TAXI RANK TURN RIGHT INTO ILLING ROAD INTO THOMPS INTO NEWCASTLE ROAD N11 TURN RIGHT INTO R602 ROAD TURN RIGHT INTO INTO WESSELS STATION TAXI RANK.	

		transport Department: Transport Province of KwaZulu-Natal	GAZETTE LGKZNG74-2018-JAN REGION: ALL
12.373	LADYSMI	TH TO ESTCOURT.	
	INBOUND		
		ELL STREET TAXI RANK, TURN LEFT INTO QUEEN STREET, TURN FT INTO R103, PROCEED R103 INTO HARDING STREET, TURN LEF	
	OUTBOUN	ND.	
	STREET,	TCOURT TAXI RANK, TURN LEFT INTO ALEXANDRA STREET, TUR INTO R103, PROCEED ALONG R103, TURN LEFT INTO N11, INTO L AND TURN RIGHT INTO LYELL STREET.	
12.374	LADYSMI	TH/LYELL STREET TO GREEN POINT.	
	INBOUND		
	ALONG L	ELL STREET TAXI RANK TURN LEFT INTO QUEEN STREET TURN I YELL STREET TURN LEFT INTO N11 TURN RIGHT INTO R616 PROC TO GELUKSBURG ROAD TURN LEFT INTO D 282 PROCEED ALONG	CEED ALONG R616 TURN
	OUTBOUN	ND.	
	R616 PRC	REEN POINT TAXI RANK INTO D282 TURN RIGHT INTO GELUKSBU DCEED AND TURN LEFT INTO R103 TURN LEFT INTO N11 ALONG I GHT INTO LYELL STREET TAXI RANK.	
12.375	STEADVIL	LE TO LADYSMITH / LYELL STREET TAXI RANK	
	INBOUND		
	OFF AND	EADVILLE TAXI RANK AT MADIBA STREET, JOIN CEMETRY ROAD LOAD PASSENGERS, TURN RIGHT TO ALFRED STREET, TURN LE LL STREET, TURN LEFT TO LYELL STREET TAXI RANK.	
	OUTBOUN	ND.	
	JOIN CRA	ELL STREET TAXI RANK, TURN LEFT TO QUEEN STREET, TURN R WSHAW ROAD, TURN RIGHT TO ALFRED STREET, TURN LEFT TO D PASSENGERS, TURN RIGHT TO CEMETERY ROAD, JOIN MADIB	DILLING ROAD, OFF LOAD
12.376		EADVILLE TAXI RANK, JOIN MADIBA ROAD, TURN LEFT TO TSAKA ROAD, AND PROCEED TO PIETERS INDUSTRIAL AREA, RETURN I	

		transport Department: Transport Province of KwaZulu-Natal	GAZETTE LGKZNG74-2018-JAN REGION: ALL
12.377	HOBSLAN	ID TO LADYSMITH / LYELL STREET TAXI RANK.	
	INBOUND		
	ALONG D3 OFF, LOA D343 ROA ALONG DI ALONG, T	PROVED TAXI RANK D 343 ROAD, ALONG D343 ROAD, LOAD AND OI 343 ROAD, EMHLANGANYELWA, TURN OFF, LOAD AND OFF LOAD D D AND OFF LOAD ALONG D343 ROAD KWA-MANZINI TURN OFF, LOA AD INTO HYDEPARK ROAD, OFF LOAD ONLY, ALONG HYDE PARK IN IAMOND ROADS, OFF LOAD ONLY, ALONG DIAMOND ROAD, TURN L URN RIGHT INTO MURCHISON STREET, TURN LEFT INTO ALEXAND IRA STREET TURN RIGHT INTO LYELL STREET AND TURN LEFT INTO	343 ROAD NGOJE, TURN D AND OFF LOAD ALONG TO DIAMOND ROAD, EFT INTO EGERTON ROAD ER STREET, ALONG
	OUTBOUN	ND.	
	STREET, I STREET, ROAD, IN NGOJE, L	ELL STREET TAXI RANK OPPOSITE OK TURN RIGHT INTO LYELL STI INTO CRAWSHAW ROAD, TURN LEFT INTO ALBERT STREET, TURN I TURN LEFT INTO EGERTON ROAD, TURN RIGHT INTO DIAMOND RO TO D343 ROAD, KWA-MANZINI TURN OFF, LOAD AND OFFLOAD ALO OAD AND OFFLOAD D343, TURN OFF EMHLANGANYELWA SCHOOL, AD INTO APPROVED TAXI RANK AT HOBSLAND.	RIGHT INTO MURCHISON AD, INTO HYDE PARK NG D343 ROAD, TURN OFF
12.378	PROCEED DRIEFON ROAD AN ALFRED S MURCHIN	PROVED TAXI RANK AT BURFORD - ESIDAKENI, TURN LEFT OR RIG D ALONG D287 INTO SGODIPHOLA, LOAD AND OFFLOAD ALONG D28 TEIN ROAD AND TURN RIGHT INTO NEWCASTLE ROAD N11.TURN LI D PROCEED WITH THOMPSON ROAD INTO ILLING ROAD, OFFLOAD, STREET ALONG SALLFRED STREET AND TURN LEFT INTO MURCHIS ISON OFFLOAD AND TURN LEFT INTO KING STREET AND TURN LEF BHT INTO LYELL STREET TAXI RANK AND RETURN TO ILLING ROAD.	37 AND TURN RIGHT INTO EFT INTO THOMPSON TURN RIGHT INTO ON STREET ALONG T INTO LYELL STREET AND
	-	FRED STREET TURN LEFT INTO CRAWSHAW ROAD INTO CRAWSHA ALONG LYELL STREET TURN LEFT INTO LYELL STREET TAXI RANK,	
12.379	MODDEL	KLOOF TO LADYSMITH.	
	INBOUND		
	RIGHT IN FOURTH S STREET A INTO KOM ALONG NI	AITHILL TAXI RANK TURN LEFT INTO HELPMEKAAR ROAD AND LEFT TO FIRST AVENUE, RIGHT INTO SIXTH STREET, RIGHT INTO THIRD / STREET, RIGHT INTO SECOND AVENUE, LEFT INTO AQUARUIS ROA AND JOIN MULLER STREET, RIGHT INTO METFORD ROAD, LEFT INTO (MANDO ROAD, RIGHT INTO RIDDEL ROAD, RIGHT INTO NEWCASTL EWCASTLE ROAD N11 TURN LEFT INTO THOMPSON ROAD INTO ILL D TURN RIGHT INTO ALFRED STREET, LEFT INTO CRAWSHAW ROAI K.	AVENUE, LEFT INTO D, LEFT INTO FIRST D LONGTON ROAD, LEFT E ROAD N11 PROCEED ING ROAD, OFFLOAD AND
	ALTERNA	TIVELY.	
		FRED STREET TURN LEFT INTO MURCHISON STREET, TURN LEFT II O LYELL STREET TAXI RANK.	NTO KING STREET, TURN
	OUTBOUN	ND.	
	INTO CRA ROAD AN AVENUE, AQUARIU ROAD TUI RIDDEL R	ELL STREET TAXI RANK TURN LEFT INTO QUEEN STREET TURN RIG WSHAW ROAD INTO NEWCASTLE ROAD N11 PROCEED AND TURN D TURN LEFT INTO FIRST AVENUE TURN RIGHT INTO SIXTH STREE TURN LEFT INTO FOURTH STREET, TURN RIGHT INTO SECOND AVI S ROAD, TURN LEFT INTO FIRST AVENUE, JOIN MULLER STREET, R RN LEFT INTO LONGTON AVENUE, TURN LEFT INTO KOMMANDO RO OAD, TURN RIGHT INTO NEWCASTLE ROAD, LEFT INTO HELPMEKA . TAXI RANK.	RIGHT INTO HELPMEKAAR T TURN LEFT INTO THIRD ENUE, TURN LEFT INTO IGHT INTO METFORD DAD TURN RIGHT INTO

	transport Department: Transport Province of KwaZulu-Natal	GAZETTE LGKZNG74-2018-JAN REGION: ALL
	INBOUND: FROM KIRKINTULOCK TAXI RANK, ALONG PASSENGERS, TURN RIGHT INTO WATERSMEET RO PASSENGERS, WATERSMEET ROAD, TURN LEFT INT TURN LEFT INTO PORT ROAD, ALONG PORT ROAD, ALEXANDRA STREET, TURN RIGHT INTO LYELL STR OR FROM PORT ROAD INTO KING STREET, TURN LE RIGHT INTO LYELL STREET TAXI RANK.	AD, VIA PEACETOWN, LOAD AND OFF LOAD O R103, HARRISMITH ROAD, ALONG R103 ROAD, TURN LEFT INTO KEATE STREET, PROCEED INTO EET, TURN LEFT INTO LYELL STREET TAXI RANK
	OUTBOUND: FROM LYELL TAXI RANK, TURN LEFT IN STREET, ALONG LYELL STREET, TURN RIGHT INTO I ROAD OR FROM LYELL STREET TAXI RANK, TURN LI STREET, TURN RIGHT INTO PORT ROAD, TURN RIGH INTO WATERSMEET ROAD INTO PEACETOWN, OFF I WATERSMEET ROAD, TURN LEFT INTO KIRKINTULO KIRKINTULOCK TAXI RANK.	KING STREET, ALONG KING STREET, INTO PORT EFT QUEEN STREET, TURN LEFT INTO KEATE IT INTO R103 HARRISMITH ROAD, TURN RIGHT OAD AND LOAD PASSENGERS, PROCEED ALONG
12.381	KLEINFONTEIN TO LADYSMITH / LYELL STREET TAX	I RANK
	INBOUND FROM EMBONDWENE KLEINFONTEIN TAXI RANK PR PROCEED TO RIERSIDE OFFLOAD AND LOAD AND P INTO DEBEERS PASS, TURN INTO BESTERS ROAD A PROCEED INTO PORT ROAD, TURN LEFT INTO KEAT INTO LYELL STREET TAXI RANK. ALTERNATIVLEY, FROM PORT ROAD INTO KING STR	ROCEED INTO INKUTHU ROAD AND TURN LEFT ND TURN LEFT INTO HARRISMITH ROAD R103 AND E STREET INTO ALEXANDRA STREET TURN RIGHT
	RIGHT INTO LYELLE STREET TAXI RANK.	EET, TORN LEFT INTO LTELL STREET AND TORN
	OUTBOUND FROM LYELL STREET TAXI RANK TURN LEFT INTO C AND TURN RIGHT INTO PORT ROAD.	
	ALTERNATIVELY, FROM LYLLE STREET TAXI RANK T LYELL STREET, TURN RIGHT INTO KING STREET, TU HARRISMITH ROAD R103. PROCEED WITH HARRISM INTO DEBEERS PASS, PROCEED AND TURN RIGHT I OFF, OFFLOAD AND LOAD AND PROCEED TO EMADO EMBONDWANE KLEINFONTEIN TAXI RANK.	RN ITO KING STREET THEN PORT ROAD AND INTO ITH ROAD R103 AND TURN INTO BESTER ROAD, NTO INKUTHU ROAD THEN INTO RIVERSIDE TURN
	FROM NYONI TAXI RANK TO POINT WITHIN THE PRC DOWN OF PASSENGERS EN ROUTE.	VINCE OF KZN ONLY. NO PICKING UP OR SETTING
12.383	WASBANK TO LADYSMITH / ILLING ROAD TAXI RANK	A
	INBOUND FROM WASBANK TAXI RANK TURN LEFT IN LEFT INTO NEWCASTLE N11 LOAD AND OFFLOAD IN OFFLOAD PROCEED BY NEWCASTLE ROAD N11, EN LEFT INTO THOMPSON ROAD INT ILLING ROAD LOAI STREET TURN LEFT INTO CRAWSHAW ROAD INTO L TAXI RANK OPPOSITE OK'S AND BACK TO ILLING RO	TO MATIWANE STATION TURN OFF LOAD AND DAKANE TURN OFF LOAD AND OFFLOAD TURN O AND OFFLOAD TURN RIGHT INTO ALFREAD YELL STREET TURN LEFT INTO LYELL STREET
	OUTBOUND FROM ILLING ROAD TAXI RANK TURN LE STREET TURN RIGHT INTO NEWCASTLE ROAD N11 (INTO ILLING ROAD INTO THOMPSON ROAD TURN RI INTO R602 LOAD AND OFFLOAD ALONG R602 ROAD WASBANK TAXI RANK.	OR FROM ILLING ROAD TAXI RANK TURN RIGHT GHT INTO NEWCASTLE ROAD N11 TURN RIGHT
	CHARTER SERVICE FROM KLIPRIVER TAXI RANK TO PICKING UP OR SETTING DOWN OF PASSENGERS E	
	FROM LADYSMITH TO JOHANNESBURG CONVEYING	
12.386	FROM HYDEPARK-LADYSMITH TO BUSHBUCKRIDGE	-BUFFELHOEK AND RETRUN.
12.387	FROM LADYSMITH-LIMIT HILL TO PRETORIA-BRITS A	ND RETURN.
12.388	FROM LADYSMITH (EZAKHENI) TO ULUNDI AND RET	JRN
	FROM LADYSMITH (EZAKHENI) TO TZANEEN CONVE RETURN	YING FAMILY MEMBERS FOR WEDDING AND



Department: Transport Province of KwaZulu-Natal



12.390	FROM LADYSMITH TO BULWER (SANTACOW) CONVEYING CHURCH MEMBERS FOR CHURCH AND RETURN.
12.391	FROM LADYSMITH TO BLOEMFONTEIN CONVEYING FAMILY MEMBERS FOR FUNERAL AND RETURN.
12.392	FROM LADYSMITH TO BLOEMFONTEIN CONVEYING CHURCH MEMBERS FOR CHURCH AND RETURN.
12.393	FROM LADYSMITH TO BLOEMFONTEIN CONVEYING CHURCH MEMBERS FOR CHURCH AND RETURN.
12.394	FROM LADYSMITH TO STANGER(KWAMAPHULO) CONVEYING LADYSMITH PROVINCIAL HOSPITAL STAFF FOR FUNERAL AND RETURN
12.395	FROM LADYSMITH TO JOHANNESBURG (ORANGE FARM) CONVEYING MASAKHANE SOCIETY FOR FUNERAL DIRECT AND RETURN
12.396	FROM LADYSMITH CONVEYING CHURCH MEMBERS TO JOHANNESBURG AND RETURN
12.397	FROM LADYSMITH TO WITBANK CONVEYING CHURCH MEMBERS FOR CHURCH AND RETURN.
12.398	FROM LADYSIMTH TO JOHANNESBURG CONVEYING FAMILY MEMBERS FOR FUNERAL AND RETURN.
12.399	FROM LADYSMITH TO JOHANNESBURG CONVEYING FAMILY MEMBERS FOR WEDDING AND RETURN
12.400	FROM LADYSMITH CONVEYING CHURCH MEMBERS TO DURBAN (CLERMONT) FOR CHURCH AND RETURN.
12.401	FROM LADYSMITH TO JOHANNESBURG CONVEYING CONSUMERS TO BUY GOODS AND RETURN.
12.402	FROM LADYSMITH TO WITBANK CONVEYING CHURCH FOR CHURCH AND RETURN.
12.403	FROM LADYSMITH TO DURBAN CONVEYING CHURCH MEMBERS FOR CHURCH AND RETURN.
12.404	FROM LADYSMITH TO VREDE CONVEYING FAMILY MEMBERS FOR FUNERAL AND RETURN.
12.405	FROM LADYSMITH TO NORTH WEST (MAFIKENG) CONVEYING FAMILY MEMBERS FOR FUNERAL AND RETURN.
12.406	FROM LADYSMITH TO EMPANGENI CONVEYING FAMILY MEMBERS FOR UMEMBESO AND RETURN.
12.407	FROM LADYSMITH TO JOHANNESBURG (CARLETONVILLE) CONVEYING CUSHIAN CHURCH YOUTH MEMBERS FOR YOUTH CONFERENCE AND RETURN
12.408	FROM LADYSMITH TO DURBAN CONVEYING CHURCH MEMBERS FOR CHURCH AND RETURN.
12.409	FROM LADYSMITH CONVEYING EMNABITHI CHURCH MEMBERS TO EMANDENI AND RETURN.
12.410	FROM LADYSMITH TO JOHANNESBURG CONVEYING FAMILY FOR WEDDING AND RETURN.
12.411	FROM LADYSMITH TO DURBAN CONVEYING FAMILY MEMBERS FOR WEDDING AND RETURN.
12.412	FROM EMPANGENI PASS MELMOTH TO VRYHEID PASS BLOOD RIVER TO UITRECH TO OSIZWENI TO MADADENI TO NEWCASTLE AND RETURN THE SAME ROUTES
12.413	FROM LADYSMITH TO PRETORIA CONVEYING FAMILY MEMBERS FOR FUNERAL AND RETURN.
12.414	FROM LADYSMITH TO HARRISMITH CONVEYING FAMILY MEMBERS FOR FUNERAL AND RETURN.
12.415	FROM LADYSMITH (STEADVILLE) TO MTUBATUBA (KWAMSANE) CONVEYING CHURCH MEMBERS FOR FUNERAL AND RETURN
12.416	FROM LADYSMITH (TOWN) TO JOHANNESBURG (TOWN) CONVEYING COMMUNITY MEMBERS TO BUY GOODS AND RETURN.
12.417	FROM LADYSMITH TO DURBAN CONVEYING CHURCH MEMBERS FOR CHURCH CONFERENCE AND RETURN
12.418	FROM LADYSMITH TO QWAQWA CONVEYING CHURCH MEMBERS AND RETURN.
12.419	FROM LADYSMITH TO NORTH-WEST (KLERKSDORP) CONVEYING FAMILY MEMBERS FOR WEDDING AND RETURN
12.420	FROM LADYSMITH TO VREDE CONVEYING EMBALEHLE MEMBERS FOR MEETING AND RETURN.



Transport Province of KwaZulu-Natal

12.421	FROM LADYSMITH TO VREDE CONVEYING IMBALENHLE SOCIETY FOR MEETING AND RETURN.
12.422	FROM LADYSMITH TO JOHANNESBURG (SOWETO) CONVEYING FAMILY MEMBERS FOR UMEMBESO AND RETURN
12.423	FROM LADYSMITH TO JOHANNESBURG CONVEYING COMMUNITY MEMBERS FOR TRIP AND RETURN
12.424	FROM LADYSMITH TO CAPETOWN CONVEYING TEACHER FOR A TRIP AND RETURN
12.425	FROM LADYSMITH TO JOHANNESBURG CONVEYING FAMILY MEMBERS FOR WEDDING AND RETURN.
12.426	FROM LADYSMITH TO DURBAN CONVEYING COMMUNITY MEMBERS AND RETURN
12.427	FROM LADYSMITH TO JOHANNESBURG CONVEYING CHURCH MEMBERS AND RETURN.
12.428	FROM LADYSMITH TO MPUMALANGA (PIET RETIEF) CONVEYING CHURCH MEMBERS AND RETURN.
12.429	FROM LADYSMITH TO EMPANGENI CONVEYING CHURCH MEMBERS FOR CHURCH AND RETURN.
12.430	FROM LADYSMITH TO BLOEMFONTEIN CONVEYING FAMILY MEMBERS FOR LOBOLA NEGoTIATIONS AND RETURN
12.431	from ladysmith to empangeni conveying wedding and return.
12.432	FROM LADYSMITH TO QWAQWA CONVEYING STUDENT FOR REGISTRATION AND RETURN
12.433	FROM LADYSMITH TO NEWCASTLE CONVEYING FAMILY AND FRIENDS FOR MEMBESO AND RETURN.
12.434	FROM LADYSMITH TO PRETORIA (MABOPANE) CONEYING FAMILY MEMBERS FOR WEDDING AND RETURN
12.435	FROM LADYSMITH TO PRETORIA (SOSHANGUVE) CONVEYING FAMILY MEMBERS FOR WEDDING AND RETURN
12.436	FROM LADYSMITH TO JOHANNESBURG CONVEYING FAMILY MEMBERS FOR WEDDING AND RETURN.
12.437	FROM LADYSMITH TO JOHANNESBURG CONVEYING FAMILY MEMBERS FOR FUNERAL AND RETURN.
12.438	FROM LADYSMITH, NKUTHU AREA TO A WEDDING IN NEWCATLE AND RETURN
12.439	FROM BERGVILLE TO DURBAN AND RETURN

		Cransport Department: Fransport Province of KwaZulu-N			GAZETTE LGKZNG74-2018-JAN REGION: ALL
12.440	OLDER CHI STARTING	POINT- 554 GUMTREE	STREET		
	INTO NAZA NAZARETH INTO MKHIZ 3 CHILDREI TWO MORE ROAD PICK MARIST RO AND LEFT I INTO ALEXA	RETH DRIVE AND PIC DRIVE AND PICKUP T ZA ROAD THEN LEFT I N AT 6 ZIQUBU ROAD. CHILDREN AT 24 ZIQ UP TWO CHILDREN A DAD ACROSS CAVERS NTO 4TH AVENUE THI	K UP THREE CHILDRI WO CHILDREN. TUR NTO HLONGWA STRI PROCEED TO L7 ZIO UBU. TAKE RIGHT B. T 32 HLONGWA STR HAM ROAD ONTO 5T EN LEFT INTO MARIA LEFT INTO TRAFFOI	QUBU ROAD AND PICK U ACK 03 CHILDREN. TURN EET. THEN LEFT INTO W H AVENUE. THEN RIGHT NHILL ROAD ACROSS HE RD ROAD, RIGHT INTO M	IVE. PRECEDE TO 44 TH DRIVE THEN RIGHT IQUBU ROAD AND PICKUP P TWO CHILDREN UP N LEFT INTO HLONGWA ILSON DRIVE, LEFT INTO TINTO MAJUBA STREET ENRY PENNINGTON ROAD
	TRIP 2:				
	HENRY PEN MAJUBA ST	OP-OFF TAKE LEFT IN NNINGTON ROAD ONT REET THEN RIGHT IN	O MARIANHILL ROAD) THEN RIGHT INTO ALE)), TAKE RIGHT ONTO 4TH ROSS COVERSHAM ROAI	HAVENUE, LEFT ONTO D INTO MARITZ ROAD,
	STREET. TH ZIQUBU RO MKHIZE RO AT 7 SAMA NAZARETH ROAD. THE LEFT INTO ROAD HENI	HEN LEFT INTO ZIQUE DAD AND PICKUP A FU DAD. RIGHT INTO SAM ROAD PICKUP 2 CHIL DRIVE THEN LEFT AC EN TURN LEFT INTO N MARITZ ROAD ACROS	U ROAD PICKUP 4 CI RTHER 3 CHILDREN. IA ROAD AND PICKUP DREN. TURN BACK A GAIN INTO DLAMINI R AZARETH DRIVE THE SS COVERSHARM RC RD, LEFT INTO TRAFF	HILDREN AT 31 ZIQUBU F TURN LEFT INTO HLONG ONE CHILD AT 2 SAMA AND LEFT INTO MKHIZE F OAD AND PICKUP 2 CHIL EN LEFT INTO MKHIZE RO AD ONTO 5TH AVENUE.	GWA THEN LEFT INTO ROAD AND THEN AGAIN ROAD LEFT INTO DREN AT 44 DLAMINI DAD THEN WILSON DRIVE,
		NOON TRIP IS THE SA ERNOON DROP-OFF F		G TRIPS EXCEPT THAT N	MORNING PICKUP POINT
12.441	FROM LAD	YSMITH TO DURBAN (ONVEYING CHURCH	MEMBERS FOR CHURC	H SERVICE AND RETURN
	FROM LAD		T (DUDUZA TOWNSH	IP) CONVEYING FAMILY I	MEMBERS FOR FUNERAL
12.443	FROM LAD	YSMITH TO JOHANNE	SBURG(SOWETO) CC	NVEYING FAMILY MEMB	ERS FOR FUNERAL AND
12.444	FROM LAD	YSMITH TO PRETORIA	CONVEYING COMM	UNITY TO BUY GOODS A	ND RETURN.
12.445	FROM LAD	YSMITH TO PIETERMA	RITZBURG(KWASWA	YIMANE) CONVEYING W	EDDING AND RETURN.
12.446	FROM LAD	TSMITH TO KWASWAY	IMANE CONVEYING	FAMILY MEMBERS FOR V	WEDDING AND RETURN
	FROM LADY RETURN	YSMITH TO JOHANNE	SBURG CONVEYING	CHURCH MEMBERS FOR	CHURCH SERVICE AND
12.448	FROM LAD	YSMITH TO DURBAN (CONVEYING TEACHE	RS FOR SOCIAL EVENT A	AND RETURN
12.449	LADYSMITH EVENT AND		ARKEKRAAL) CONVE	YING FAMILY MEMBERS	FOR TRADITIONAL
12.450		YSMITH(WATERSMEE ND RETURN.	T) TO PRETORIA(HAN	/MANSKRAAL) CONVEYI	NG UNION MEMBERS FOR
12.451	FROM LAD	YSMITH TO PORT SHE	PSTONE CONVEYING	G CHURCH MEMBERS FO	OR CHURCH AND RETURN.
12.452		YSMITH TO MPUMALA AL EVENT AND RETUI		N) CONVEYING FAMILY N	IEMBERS FOR
12.453	FROM LAD	YSMITH TO IXOPO CO	NVEYING CHURCH M	IEMBERS FOR CHURCH	AND RETURN.



Department: Transport Province of KwaZulu-Natal



12.454	FROM LADYSMITH TO PRETORIA(DENNILTON) CONVEYING FAMILY MEMBER FOR WEDDING AND RETURN				
12.455	FROM LADYSMITH STEADVILLE TO CONVEYING FAMILY MEMBERS TO VOLKRUST AND RETURN				
12.456	FROM LADYSMITH CONVEYING FAMILY MEMBERS TO PIET RITIEF (MAHAMBA BORDER) AND RETURN.				
12.457	FROM LADYSMITH TO JOHANNESBURG CONVEYING COMMUNITY MEMBERS TO BUY GOODS AND RETUN.				
12.458	FROM LADYSMITH TO JOHANNESBURG CONVEYING COMMUNITY TO BUY GOODS AND RETURN.				
	FROM LADYSMITH TO PORT SHEPSTONE(TOWN) CONVEYING FET COLLEGE FOR SPORTS EVENT AND RETURN				
12.460	FROM LADYSMITH TO PORT SHEPSTONE CONVEYING TVET COLLEGE FOR SPORT GAMES AND RETURN.				
12.461	FROM LADYSMITH TO MPUMALANGA(ARMSTERDAM) CONVEYING FAMILY MEMBERS FOR FUNERAL AND DIRECT RETURN				
12.462	FROM LADYSMITH TO JOHANNESBURG CONVEYING CHURCH MEMBERS FOR CHURCH AND RETURN.				
12.463	FROM LADYSMITH TO GERMISTON(KATLEHONG) CONVEYING ST.JONES CHURCH MEMBERS FOR CHURCH SERVICE DIRECT AND RETURN				
12.464	FROM LADYSMITH TO JOHANNESBURG CONVEYING CHURCH MEMBERS FOR CHURCH AND RETURN.				
12.465	FROM LADYSMITH TO BLOEMFONTEIN(BOTSHABELO) CONVEYING CHURCH MEMBERS FOR CHURCH SERVICE AND RETURN				
12.466	FROM LADYSMITH(STEADVILLE) TO MANDENI CONVEYING THE UNITED APOSTOLIE FAITH CHURCH MEMBERS FOR CHURCH CONFERENCE AND RETURN				
12.467	FROM LADYSMITH TO STANDERTON CONVEYING CHURCH MEMBERS FOR CHURCH AND RETURN.				
12.468	FROM LADYSMITH TO VRYHEID CONVEYING HOLY ETHOPIAN CATHOLIC CHURCH MEMBERS FOR CONVENTION AND RETURN.				
12.469	FROM LADYSMITH TO PRETORIA CONVEYING FAMILY MEMBERS FOR FAMILY MEETING AND RETURN.				
12.470	FROM LADYSMITH TO FREE-STATE(HARRISMITH) CONVEYING METHODIST CHURCH MEMBERS FOR FUNERAL AND RETURN				
12.471	FROM LADYSMITH TO STANGER(KWAMAPHUMULO) CONVEYING LADYSMITH PROVINCIAL HOSPITAL STAFF FOR FUNERAL AND RETURN.				

		transport Department: Transport Province of KwaZulu-Natal		GAZETTE LGKZNG74-2018-JAN REGION: ALL		
1)	Application	Number: APP0095735	2)	Gazette Number: LGKZNG74-2018-JAN		
3)	Applicant: 7 ID NO. 6103 Association ASSOCIATIO	265152088 I: THUTHUKANIMATHULI TAXI	4)	Applicant Address: P O BOX 1308 AMANZIMTOTI AMANZIMTOTI KWA-ZULU NATAL 4125		
5)) Existing Licence Holder: NOT APPLICABLE ID NO. NOT APPLICABLE			Existing Licence Holder Address: NOT APPLICABLE		
7)	Type of app	lication: NEW OPERATING LICENCE	8)	Operating Licence Number: NOTAVAILABLE		
9)	Vehicle Typ	e: MINIBUS	10)	1 X 14 (SEATED) + 0 (STANDING)		
11)	Region: NIN	IGIZMU 1				
12.1	HARDIN	G TO JOHANNESBURG.				
	PASS UN STREET VILLIERS TURN RI APPROV ROUTE I	MZIMKHULU, RICHMOND, THORNVILLE, ANE IN PIETERMARITZBURG, JOIN N3 AND PAS S, HEIDELBERG, BOKSBURG, SPRUIT, ALBE GHT INTO DE VILLIERS IN JOHANNESBURG (ED TAXI RANK IN JOHANNESBURG. OFFLO N REVERSE.) JOIN S HOV RTON G PARI	WICK, MOOI RIVER, HARRISMITH, WARDEN, N AND JOINING M2 TO RISSIK STREET AND RK CITY TAXI RANK AND PROCEED INTO		
12.2	HARDIN	G TAXI RANK TO DURBAN.				
	INTERSE HAWKIN ALONG I LEFT IN HUIS), T (OFFLOA AVENUE DUTCH I	APPROVED TAXI RANK IN HARDING, TURN LEFT TO FIELD STREET UPON REACHING THE INTERSECTION, TURN LEFT INTO LIVINGSTONE STREET UNTIL APPROACHING LIVINGSTONE / HAWKINS STREET INTERSECTION, TURN RIGHT INTO HAWKINS STREET LEADING TO N2. PROCEED ALONG N2 AND TURN TO THE RIGHT (EAST) PROCEED AND TURN LEFT INTO JOYNER ROAD, TURN LEFT INTO PROSPECTON ROAD, TURN RIGHT TO WILCOX ROAD, TURN RIGHT TO OLD MAIN ROAD (TE HUIS), TURN RIGHT TO MOBENI ROAD JOIN HIMALAYAS ROAD (PENDLEBURY ROAD), TO RANK 59A (OFFLOAD & LOAD), (SWINTON ROAD), PROCEED TO N2 UNTIL YOU JOIN SMITH STREET, WARWICK AVENUE, OLD DUTCH ROAD, CENTENARY UNTIL YOU JOIN SMITH STREET, WARWICK AVENUE, OLD DUTCH ROAD, CENTENARY UNTIL YOU REACH RANK B. OFFLOAD, LOAD AND RETURN ALONG THE FORWARD ROUTE IN REVERSE.				
12.3	HARDIN	G TAXI RANK TO KOKSTAD.				
	INTERSE HAWKIN ALONG I	S STREET INTERSECTION TURN RIGHT INT	REET O HAV PROCE	UNTIL YOU APPROACH THE LIVINGSTONE / WKINS STREET LEADING TO N2. PROCEED EED INTO APPROVED TAXI RANK IN KOKSTAD		
12.4	HARDIN	G TAXI RANK TO IZINGOLWENI.				
	INTERSE / HAWKII ALONG I	NS STREET INTERSECTION; TURN RIGHT IN N2AND TURN TO THE RIGHT (EAST) PROCE /ED TAXI RANK IN IZINGOLWENI. OFFLOAD,	E STR NTO H ED UN	REET UNTIL YOU APPROACH THE LIVINGSTONE HAWKINS STREET LEADING TO N2. PROCEED		
12.5	HARDIN	G TAXI RANK TO EGUGWINI.				
	INTERSE HAWKIN ALONG I AND PRO	S STREET INTERSECTION; TURN RIGHT IN N2 AND TURN TO THE RIGHT, PROCEED UN	REET TO HA ITIL Y	O FIELD STREET UPON REACHING THE ⁻ UNTIL APPROACHING THE LIVINGSTONE / AWKINS STREET LEADING TO N2. PROCEED (OU TURN TO THE LEFT TO UMZIMKULU ROAD I. OFFLOAD, LOAD AND RETURN ALONG THE		

	transport Department: Transport Province of KwaZulu-Natal	GAZETTE LGKZNG74-2018-JAN REGION: ALL			
12.6	INTERSECTION, TURN LEFT INTO LIVING HAWKINS STREET INTERSECTION; AND PROCEED ALONG N2 AND TURN LEFT (V	G TURN LEFT TO FIELD STREET UPON REACHING THE STONE STREET UNTIL APPROACHING THE LIVINGSTONE / TURN RIGHT INTO HAWKINS STREET LEADING TO N2. /EST), PROCEED UNTIL TURNING TO THE LEFT (WEZA ROAD), RANK IN KWA-JALI (D862). OFFLOAD, LOAD AND RETURN RSE.			
12.7	INTERSECTION, YOU TURN LEFT INTO L / HAWKINS STREET INTERSECTION; TUF	G TURN LEFT TO FIELD STREET UPON REACHING THE VINGSTONE STREET UNTIL APPROACHING THE LIVINGSTONE N RIGHT INTO HAWKINS STREET LEADING TO N2. PROCEED CEEDS INTO APPROVED TAXI RANK IN IKHWEZI (WEZA ROAD). HE FORWARD ROUTE IN REVERSE.			
12.8	INTERSECTION, TURN LEFT INTO LIVING HAWKINS STREET INTERSECTION; TURN	G TURN LEFT TO FIELD STREET UPON REACHING THE STONE STREET UNTIL YOU APPROACH THE LIVINGSTONE / I RIGHT INTO HAWKINS STREET LEADING TO N2. PROCEED I) INTO APPROVED TAXI RANK IN SAWMILL. OFFLOAD, LOAD			
12.9	FROM APPROVED TAXI RANK IN HARDING TURN LEFT TO FIELD STREET UPON REACHING THE INTERSECTION, LEFT INTO LIVINGSTONE STREET UNTIL APPROACHING THE LIVINGSTONE / HAWKINS STREET INTERSECTION, TURN RIGHT INTO HAWKINS STREET LEADING TO N2. AT HAWKINS STREET TURN LEFT AND PROCEED ALONG BIZANA ROAD UNTIL YOU TURN TO THE LEFT TO KWA-GQIGQA ROAD P327 AND PROCEED INTO APPROVED TAXI RANK. OFFLOAD, LOAD AND RETURN ALONG THE FORWARD ROUTE IN REVERSE.				
12.10	LIVINGSTONE / FIELD STREET INTERSEC APPROACH THE LIVINGSTONE / HAWKIN BIZANA ROAD UNTIL YOU TURN TO THE	G TURN TO FIELD STREET UPON REACHING THE CTION, YOU TURN LEFT INTO LIVINGSTONE STREET UNTIL YOU S STREET YOU TURN TO THE LEFT AND PROCEED WITH LEFT TO KWAMACHI ROAD P58 AND PROCEED INTO AND RETURN ALONG THE FORWARD ROUTE IN REVERSE.			
12.11		G PROCEED ALONG HAWKINS STREET INTO N2, JOIN R56 TO FFLOAD, LOAD AND RETURN ALONG THE FORWARD ROUTE IN			
12.12	HARDING TO BIZANA. FROM APPROVED TAXI RANK HARDING YOU JOIN GUNDRIFT/BIZANA, AND TURN	PROCEED ALONG HAWKINS STREET INTO N2, PROCEED UNTIL LEFT INTO R56 TO APPROVED TAXI RANK IN BIZANA IN THE ETURN ALONG THE FORWARD ROUTE FORWARD ROUTE IN			
12.13	TOWARDS KOKSTAD THEN TURN LEFT I PROCEED INTO APPROVED TAXI RANK I OFFLOAD, LOAD AND RETURN ALONG T	HE FORWARD ROUTE IN REVERSE. (R61) TOWARDS BIZANA, TURN LEFT AND JOIN HARDING ROAD			
12.14	FROM APPROVED TAXI RANK IN HARDIN AND PASS KOKSTAD AND TURN LEFT TO PROCEDD AND TURN RIGHT AT MAGUSI ALONG R61 TO LUSIKISIKI TAXI RANK. O	G PROCEED ALONG HAWKINS STREET INTO N2, PROCEED WARDS UMTATA AND TURN LEFT INTO R61 (PHAKADE) HENI AND PROCEED TO FLAGSTAFF (DROP OFF), PROCEED FFLOAD, LOAD AND RETURN ALONG THE FORWARD ROUTE IN GUSHENI (R61) TOWARDS BIZANA, TURN LEFT AND JOIN			
12.15	INTERSECTION, TURN LEFT INTO LIVING HAWKINS STREET INTERSECTION, AND PROCEED ALONG N2, TURN TO THE RIG	IRN LEFT TO FIELD STREET UPON REACHING THE STONE STREET UNTIL APPROACHING THE LIVINGSTONE / TURN RIGHT INTO HAWKINS STREET LEADING TO N2. HT (EAST) AND PROCEED TO APPROVED TAXI RANK IN PORT JRN ALONG THE FORWARD ROUTE IN REVERSE.			

	transport Department: Transport Province of KwaZulu-Natal	GAZETTE LGKZNG74-2018-JAN REGION: ALL
12.16	HARDING TAXI RANK TO PIETERMARITZBURG. FROM HARDING TAXI RANK, TURN LEFT TO FIELD STREET, UPON REA TURN LEFT INTO LIVINGSTONE STREET UNTIL APPROACHING THE LIV INTERSECTION, AND TURN RIGHT INTO HAWKINS STREET LEADING T (WEST) PROCEED UNTIL TURNING RIGHT TO R56. PROCEED ALONG F IXOPO, RICHMOND, AND AT PIETERMARITZBURG EITHER TURN LEFT LEFT INTO COMMERCIAL ROAD UNTIL JOINING LONGMARKET STREET PIETERMARITZBURG. OFFLOAD, LOAD AND RETURN ALONG THE FOR ONLY DROP OFF AT MZIMKHULU, IXOPO AND RICHMOND.	VINGSTONE / HAWKINS STREET O N2. AT N2, TURN TO THE LEFT R56 AND PASS UMZIMKULU, INTO COLLEGE ROAD OR TURN T INTO APPROVED TAXI RANK IN
12.17	THUTHUKANI TAXI OWNERS ASSOCIATION VERULAM TO NDWEDWE COURT: FROM POINT A IRELAND STREET TAXI RANK IN VERULAM TURNING RI STREET, LOADING AND OFF-LOADING, PROCEED TO P98 LOADING AN P713 LOADING AND OFF-LOADING TURNING RIGHT TO D1515 LOADING TO NTAPHUKA PRIMARY SCHOOL POINT B, FROM NTAPHUKA PRIMAR RIGHT TO D1649 LOADING AND OFF-LOADING TO REACH NDODEMBI F TO POINT B NTAPHUKA PRIMARY SCHOOL LOADING AND OFF-LOADIN TURN LEFT TO D1515 LOADING AND OFF-LOADING, PROCEED TO REA AND OFF-LOADING , PROCEED THROUGH P713 TO REACH P100 NAD T AND OFF-LOADING, PROCEED TO REACH POINT C NDWEDWE MAGIST THE SAME ROUTE LOADING AND OFF-LOADING TO REACH POINT A IR VERULAM.	ND OFF-LOADING TURN RIGHT TO G AND OFF-LOADING, PROCEED RY, TURN RIGHT TO D1651, TURN PRIMARY SCHOOL AND RETURN NG, FROM POINT B NTAPHUKA, ACH P713, TURN RIGHT LOADING TURN LEFT ON P100 LOADING TRATE COURT AND RETURN ON
12.18	VERULAM TO BUFFELSDRAAI: FROM IRELAND STREET TAXI RANK TURN RIGHT AT THE ROBOT TO T OFF-LOADING, TURN LEFT TO OAKLANDS DRIVE LOADING, TURN RIG LOADING AND OFF-LOADING, PROCEED TO FIREWOOD ROAD LOADIN RIGHT TO REDCLIFFE DRIVE LOADING AND OFF-LOADING , TURN LEF DRIVE, RIGHT REDCLIFFE DRIVE LEFT TO P521 LOADING AND OFF-LO REACH P93 AND RETURN ON THE SAME ROUTE LOADING AND OFF-LO IRELAND STREET TAXI RANK IN VERULAM.	SHT TO WESTBROOK DRIVE, NG AND OFF-LOADING, TURN T SPORTS WAY, RIGHT OAK ADING, PROCEED STRAIGHT TO
12.19	NGONWENI/THUBALETHU TO VERULAM: FROM IRELAND STREET TAXI RANK IN VERULAM TURN RIGHT AT THE LOADING AND OFF-LOADING, PROCEED TO P98 LOADING AN OFF-LOA HOSPITAL, PROCEED PASS THUMBELA PRIMARY SCHOOL WITH P98 T REACH P100 AND TURN RIGHT P100 LOADING AND OFF-LOADING, PRO THUBALETHU HIGH SCHOOL, TURN AROUND AT THUBELETHU ON THI OFF-LOADING TO IRELAND STREET TAXI RANK IN VERULAM.	ADING PASS OSINDISWENI FURN RIGHT D33 PROCEED TO OCEED WITH P100 TO REACH
12.20	VERULAM TO HAZELMERE DAM: FROM IRELAND STREET TAXI RANK TURN LEFT AT THE ROBOT TO MO LOADING, TURN RIGHT TO SHALMAR ROAD/P79 PROCEED TO P100 LO LEFT TO P530 AND PROCEED TO P239 LOADING AND OFF-LOADING U GATE AND RETURN BACK ON THE SAME ROUTE LOADING AND OFF-LO STREET TAXI RANK.	DADING AND OFF-LOADING TURN

		transport Department: Transport Province of KwaZulu-Natal	GAZETTE LGKZNG74-2018-JAN REGION: ALL
12.21	MAGABH	ENI TO DURBAN ROUTE.	
	LEFT P19 EBOMVU, FREEWA TURN LEF RANK68.	GABHENI TAXI RANK SIDIYA HIGHWAY TURN RIGHT PICK AND DROF 7 PICK AND DROP. TURN FIRST RIGHT P97 PICK AND DROP, TURN LI , DROP ONLY. TURN LEFT P578 DROP, TURN RIGHT N2 (128), LEFT M Y STRAIGHT TO BROOK STREET. RANK 68. PROCEED WITH R102 DRO FT R603, TURN RIGHT N2 FREEWAY, TURN M4 INKOSI ALBERT LUTHU FROM P197, RIGHT TURN P578 DROP ONLY, TURN LEFT TO N2 (128), LUTHULI FREEWAY STRAIGHT TO BROOK STREET RANK 68.	EFT R102 AT EMAKETHE 4 INKOSI ALBERT LUTHULI OP TO WINKLESPRUIT, JLI TO BROOK STRRET
	ALTERNA	TIVE ROUTE.	
	DROP, TU DROP, TU RIGHT AC AMANZIM PROSPEC THOMAS LUTHUL, I TURN LEF	GABHENI TAXI RANK RIGHT SIDIYA HIGHWAY PICK AND DROP, TURI JRN LEFT D300 TO IFRACOM RAILWAY STATION, TURN LEFT R102 DF JRN RIGHT P197 PICK AND DROP, RIGHT P578 OR R603 DROP LEFT N DAMS ROAD AMANZIMTOTI, TURN RIGHT R102 KINGSWAY ROAD, TUF ITOTII RAILWAY STATION, PROCEED WITH R102 /KINGSWAYO, ROAD CTON ROAD BECOMING R102, TURN LEFT OLD MAIN ROAD, RIGHT IN LANE-ISIPHINGO RANK. BACK TO N2 NORTHBOUND, TURN LEFT TO LEFT HIMALAYAS ROAD DROP OUT ONLY, TURN RIGHT SOUTH RIGH FT M7, RIGHT M5/SARNIA ROAD BECOMING UMBILO ROAD, TURN RIGHT REA ROAD, STRAIGHT TO WEST STREET, LEFT BROOK STREET RAM	ROP TURN, LEFT P97 N2 FREEWAY, TURN RN AROUND AT STRAIGHT TO WABI ROAD, LEFT M4/ INKOSI ALBERT IT SOUTH COAST ROAD, GHT GALE STREET, TURN
12.22	TURN LEF	GABHENI TAXI RANK, TURN LEFT SIDIYA HIGHWAY, TURN RIGHT P1 FT PP78 SHERPSTONE ROAD AND MACLEAN ROAD, RANK AT UMKON URN ON THE SAME ROUTE.	
12.23	TURN LEF LEFT INW ROAD, TU	TES ARE SAME AS TO DURBAN BUT ISIPHINGO IS THE DESTINATION FT JOYNER ROAD BECOMING JEFFELS ROAD, LEFT JEFFELS ROAD, (ABI ROAD, LEFT THOMAS LANE TO THE RANK. OR N2 NORTHBOUND JRN LEFT PROSPECTION ROAD BECOMING R102, TURN LEFT OLD M, OAD, ROAD, TURN LEFT THOMAS LANE TO THE RANK AND RETURN	RIGHT OLD MAIN ROAD,), RURN RIGHT JOYNER AIN ROAD, TURN RIGHT

			transport Department: Transport Province of KwaZulu-Natal			GAZETTE LGKZNG74-2018-JAN REGION: ALL
1)	Ар	plication N	Number: APP0095770	2)	Gazette Number: LGP	KZNG74-2018-JAN
3)	ID As	plicant: Tl NO. 61032 sociation: SOCIATIO	65152088 THUTHUKANIMATHULI TAXI	4)	Applicant Address: P O BOX 1308 AMANZIMTOTI AMANZIMTOTI KWA-ZULU NATAL 4125	
5)			nce Holder: NOT APPLICABLE APPLICABLE	6)	Existing Licence Hole NOT APPLICABLE	der Address:
7)	Ту	pe of appli	cation: NEW OPERATING LICENCE	8)	Operating Licence N	umber: NOTAVAILABLE
9)	Ve	hicle Type	: MINIBUS	10)	1 X 12 (SEATED) + 0	(STANDING)
11)	Re	gion: NIN(GIZMU 1			
12.1		HARDING	TO JOHANNESBURG.			
		PASS UM STREET I VILLIERS TURN RIG APPROVE	APPROVED TAXI RANK HARDING PROCEE ZIMKHULU, RICHMOND, THORNVILLE, AND N PIETERMARITZBURG, JOIN N3 AND PAS HEIDELBERG, BOKSBURG, SPRUIT, ALBE GHT INTO DE VILLIERS IN JOHANNESBURG ED TAXI RANK IN JOHANNESBURG. OFFLO I REVERSE.) JOIN S HOV RTON PARI	ALEXANDRA ROAD IN VICK, MOOI RIVER, HA I AND JOINING M2 TO & CITY TAXI RANK AND	NTO COMMERCIAL RRISMITH, WARDEN, RISSIK STREET AND O PROCEED INTO
12.2		HARDING	TAXI RANK TO DURBAN.			
	APPROVED TAXI RANK IN HARDING, TURN LEFT TO FIELD STREET UPON REACHING THE INTERSECTION, TURN LEFT INTO LIVINGSTONE STREET UNTIL APPROACHING LIVINGSTONE / HAWKINS STREET INTERSECTION, TURN RIGHT INTO HAWKINS STREET LEADING TO N2. PROCEED ALONG N2 AND TURN TO THE RIGHT (EAST) PROCEED AND TURN LEFT INTO JOYNER ROAD, TURN LEFT INTO PROSPECTON ROAD, TURN RIGHT TO WILCOX ROAD, TURN RIGHT TO OLD MAIN ROAD (HUIS), TURN RIGHT TO MOBENI ROAD JOIN HIMALAYAS ROAD (PENDLEBURY ROAD), TO RANK 59A (OFFLOAD & LOAD), (SWINTON ROAD), PROCEED TO N2 UNTIL YOU JOIN SMITH STREET, WARWICK AVENUE, OLD DUTCH ROAD, CENTENARY UNTIL YOU JOIN SMITH STREET, WARWICK AVENUE, OLD DUTCH ROAD, CENTENARY UNTIL YOU REACH RANK B. OFFLOAD, LOAD AND RETURN ALONG THE FORWARD ROUTE IN REVERSE.				LIVINGSTONE / ING TO N2. PROCEED OYNER ROAD, TURN TO OLD MAIN ROAD (TE ROAD), TO RANK 59A 'H STREET, WARWICK RWICK AVENUE, OLD	
12.3		HARDING	TAXI RANK TO KOKSTAD.			
		INTERSE HAWKINS ALONG N	PROVED TAXI RANK IN HARDING TURN LE CTION, TURN LEFT INTO LIVINGSTONE STF STREET INTERSECTION TURN RIGHT INT 2 AND TURN LEFT (WEST) JOIN R56 AND P K. OFFLOAD, LOAD AND RETURN ALONG	REET O HA\ ROCE	UNTIL YOU APPROAC WKINS STREET LEADII EED INTO APPROVED	H THE LIVINGSTONE / NG TO N2. PROCEED TAXI RANK IN KOKSTAD
12.4		HARDING	TAXI RANK TO IZINGOLWENI.			
		INTERSE / HAWKIN ALONG N	PROVED TAXI RANK IN HARDING, TURN LE CTION YOU TURN LEFT INTO LIVINGSTONE S STREET INTERSECTION; TURN RIGHT IN 2AND TURN TO THE RIGHT (EAST) PROCE ED TAXI RANK IN IZINGOLWENI. OFFLOAD, 2SE.	E STR ITO H. ED UN	EET UNTIL YOU APPR AWKINS STREET LEAE NTIL YOU TURN TO TH	OACH THE LIVINGSTONE DING TO N2. PROCEED IE RIGHT INTO
12.5		HARDING	TAXI RANK TO EGUGWINI.			
		INTERSE HAWKINS ALONG N AND PRO	PROVED TAXI RANK IN HARDING TURN LE CTION, TURN LEFT INTO LIVINGSTONE STF STREET INTERSECTION; TURN RIGHT INT 2 AND TURN TO THE RIGHT, PROCEED UN CEED INTO APPROVED TAXI RANK IN GUG D ROUTE IN REVERSE.	REET TO HA	UNTIL APPROACHING WKINS STREET LEAD OU TURN TO THE LEF	THE LIVINGSTONE / ING TO N2. PROCEED T TO UMZIMKULU ROAD

	tran	sport		GAZETTE
	Transpo			LGKZNG74-2018-JAN REGION: ALL
12.6	INTERSECTION, T HAWKINS STREE PROCEED ALONG PROCEED AGAIN	URN LEFT INTO LIVINGS I INTERSECTION; AND T IN2 AND TURN LEFT (WI	TURN LEFT TO FIELD STREET U TONE STREET UNTIL APPROAC URN RIGHT INTO HAWKINS STRI EST), PROCEED UNTIL TURNING ANK IN KWA-JALI (D862). OFFLO SE.	HING THE LIVINGSTONE / EET LEADING TO N2. TO THE LEFT (WEZA ROAD),
12.7	INTERSECTION, Y / HAWKINS STREE ALONG N2 AND T	OU TURN LEFT INTO LIVET INTERSECTION; TURN JRN LEFT (WEST) PROC	G TURN LEFT TO FIELD STREET UN INGSTONE STREET UNTIL APPR I RIGHT INTO HAWKINS STREET EEDS INTO APPROVED TAXI RA E FORWARD ROUTE IN REVERS	COACHING THE LIVINGSTONE LEADING TO N2. PROCEED NK IN IKHWEZI (WEZA ROAD).
12.8	HARDING TAXI RA	NK TO WEZA SAWMILL.		
	INTERSECTION, T HAWKINS STREE ALONG N2 AND T	URN LEFT INTO LIVINGS	G TURN LEFT TO FIELD STREET I TONE STREET UNTIL YOU APPR RIGHT INTO HAWKINS STREET L INTO APPROVED TAXI RANK IN JTE IN REVERSE.	ROACH THE LIVINGSTONE / LEADING TO N2. PROCEED
12.9	INTERSECTION, L STREET INTERSE TURN LEFT AND F	EFT INTO LIVINGSTONE CTION, TURN RIGHT INT PROCEED ALONG BIZAN PROCEED INTO APPROV	G TURN LEFT TO FIELD STREET (STREET UNTIL APPROACHING T O HAWKINS STREET LEADING T A ROAD UNTIL YOU TURN TO TH ED TAXI RANK. OFFLOAD, LOAD	THE LIVINGSTONE / HAWKINS O N2. AT HAWKINS STREET IE LEFT TO KWA-GQIGQA
12.10	LIVINGSTONE / FI APPROACH THE L BIZANA ROAD UN	ELD STREET INTERSEC IVINGSTONE / HAWKINS TIL YOU TURN TO THE L	G TURN TO FIELD STREET UPON TION, YOU TURN LEFT INTO LIVIN STREET YOU TURN TO THE LEF EFT TO KWAMACHI ROAD P58 A AND RETURN ALONG THE FORW	NGSTONE STREET UNTIL YOU FT AND PROCEED WITH ND PROCEED INTO
12.11	HARDING TO UMZ	IMKHULU.		
			PROCEED ALONG HAWKINS ST FLOAD, LOAD AND RETURN ALC	
12.12	HARDING TO BIZA	NA.		
	YOU JOIN GUNDR	IFT/BIZANA, AND TURN	ROCEED ALONG HAWKINS STRE LEFT INTO R56 TO APPROVED TA TURN ALONG THE FORWARD RO	AXI RANK IN BIZANA IN THE
12.13	TOWARDS KOKST PROCEED INTO A	AD THEN TURN LEFT IN PPROVED TAXI RANK IN	PROCEED ALONG HAWKINS ST TO N2 TOWARDS UMTATA, TURI FLAGSTAFF. E FORWARD ROUTE IN REVERS	N LEFT INTO R61 (PHAKADE)
		TURN AT MAGUSHENI (F J TURN OFF PROCEED T	R61) TOWARDS BIZANA, TURN LE O HARDING.	EFT AND JOIN HARDING ROAD
12.14	AND PASS KOKST PROCEDD AND TO ALONG R61 TO LU REVERSE. ALTER	AD AND TURN LEFT TON JRN RIGHT AT MAGUSHI JSIKISIKI TAXI RANK. OF NATIVELY TURN AT MAC	B PROCEED ALONG HAWKINS ST VARDS UMTATA AND TURN LEF ENI AND PROCEED TO FLAGSTA FLOAD, LOAD AND RETURN ALO BUSHENI (R61) TOWARDS BIZAN OFF AND PROCEED TO HARDING	T INTO R61 (PHAKADE) FF (DROP OFF), PROCEED NG THE FORWARD ROUTE IN A, TURN LEFT AND JOIN
12.15	INTERSECTION, T HAWKINS STREE PROCEED ALONG	URN LEFT INTO LIVINGS I INTERSECTION, AND T IN2, TURN TO THE RIGH	RN LEFT TO FIELD STREET UPON TONE STREET UNTIL APPROAC URN RIGHT INTO HAWKINS STRI T (EAST) AND PROCEED TO APF RN ALONG THE FORWARD ROU	HING THE LIVINGSTONE / EET LEADING TO N2. PROVED TAXI RANK IN PORT

	transport Department: Transport Province of KwaZulu-Natal	GAZETTE LGKZNG74-2018-JAN REGION: ALL
12.16	HARDING TAXI RANK TO PIETERMARITZBURG. FROM HARDING TAXI RANK, TURN LEFT TO FIELD STREET, UPON REAC TURN LEFT INTO LIVINGSTONE STREET UNTIL APPROACHING THE LIVII INTERSECTION, AND TURN RIGHT INTO HAWKINS STREET LEADING TO (WEST) PROCEED UNTIL TURNING RIGHT TO R56. PROCEED ALONG R5 IXOPO, RICHMOND, AND AT PIETERMARITZBURG EITHER TURN LEFT IN LEFT INTO COMMERCIAL ROAD UNTIL JOINING LONGMARKET STREET PIETERMARITZBURG. OFFLOAD, LOAD AND RETURN ALONG THE FORM ONLY DROP OFF AT MZIMKHULU, IXOPO AND RICHMOND.	NGSTONE / HAWKINS STREET N2. AT N2, TURN TO THE LEFT 6 AND PASS UMZIMKULU, ITO COLLEGE ROAD OR TURN INTO APPROVED TAXI RANK IN
12.17	THUTHUKANI TAXI OWNERS ASSOCIATION VERULAM TO NDWEDWE COURT: FROM POINT A IRELAND STREET TAXI RANK IN VERULAM TURNING RIG STREET, LOADING AND OFF-LOADING, PROCEED TO P98 LOADING AND P713 LOADING AND OFF-LOADING TURNING RIGHT TO D1515 LOADING TO NTAPHUKA PRIMARY SCHOOL POINT B, FROM NTAPHUKA PRIMARY RIGHT TO D1649 LOADING AND OFF-LOADING TO REACH NDODEMBI PF TO POINT B NTAPHUKA PRIMARY SCHOOL LOADING AND OFF-LOADING TURN LEFT TO D1515 LOADING AND OFF-LOADING, PROCEED TO REAC AND OFF-LOADING , PROCEED THROUGH P713 TO REACH P100 NAD TU AND OFF-LOADING, PROCEED TO REACH POINT C NDWEDWE MAGISTF THE SAME ROUTE LOADING AND OFF-LOADING TO REACH POINT A IRE VERULAM.	O OFF-LOADING TURN RIGHT TO AND OFF-LOADING, PROCEED (, TURN RIGHT TO D1651, TURN RIMARY SCHOOL AND RETURN G, FROM POINT B NTAPHUKA, CH P713, TURN RIGHT LOADING JRN LEFT ON P100 LOADING RATE COURT AND RETURN ON
12.18	VERULAM TO BUFFELSDRAAI: FROM IRELAND STREET TAXI RANK TURN RIGHT AT THE ROBOT TO TO OFF-LOADING, TURN LEFT TO OAKLANDS DRIVE LOADING, TURN RIGH LOADING AND OFF-LOADING, PROCEED TO FIREWOOD ROAD LOADING RIGHT TO REDCLIFFE DRIVE LOADING AND OFF-LOADING , TURN LEFT DRIVE, RIGHT REDCLIFFE DRIVE LEFT TO P521 LOADING AND OFF-LOA REACH P93 AND RETURN ON THE SAME ROUTE LOADING AND OFF-LOA IRELAND STREET TAXI RANK IN VERULAM.	IT TO WESTBROOK DRIVE, G AND OFF-LOADING, TURN SPORTS WAY, RIGHT OAK DING, PROCEED STRAIGHT TO
12.19	NGONWENI/THUBALETHU TO VERULAM: FROM IRELAND STREET TAXI RANK IN VERULAM TURN RIGHT AT THE F LOADING AND OFF-LOADING, PROCEED TO P98 LOADING AN OFF-LOAD HOSPITAL, PROCEED PASS THUMBELA PRIMARY SCHOOL WITH P98 TU REACH P100 AND TURN RIGHT P100 LOADING AND OFF-LOADING, PROC THUBALETHU HIGH SCHOOL, TURN AROUND AT THUBELETHU ON THE OFF-LOADING TO IRELAND STREET TAXI RANK IN VERULAM.	DING PASS OSINDISWENI JRN RIGHT D33 PROCEED TO CEED WITH P100 TO REACH
12.20	VERULAM TO HAZELMERE DAM: FROM IRELAND STREET TAXI RANK TURN LEFT AT THE ROBOT TO MOS LOADING, TURN RIGHT TO SHALMAR ROAD/P79 PROCEED TO P100 LOA LEFT TO P530 AND PROCEED TO P239 LOADING AND OFF-LOADING UN GATE AND RETURN BACK ON THE SAME ROUTE LOADING AND OFF-LOA STREET TAXI RANK.	ADING AND OFF-LOADING TURN TIL YOU REACH THE DAMS

		transport Department: Transport Province of KwaZulu-Natal	GAZETTE LGKZNG74-2018-JAN REGION: ALL
12.21	FROM MA LEFT P19 EBOMVU, FREEWA TURN LEF RANK68.	ENI TO DURBAN ROUTE. GABHENI TAXI RANK SIDIYA HIGHWAY TURN RIGHT PICK AND DROF 7 PICK AND DROP. TURN FIRST RIGHT P97 PICK AND DROP, TURN LI DROP ONLY. TURN LEFT P578 DROP, TURN RIGHT N2 (128), LEFT M 7 STRAIGHT TO BROOK STREET. RANK 68. PROCEED WITH R102 DR 7 R603, TURN RIGHT N2 FREEWAY, TURN M4 INKOSI ALBERT LUTH FROM P197, RIGHT TURN P578 DROP ONLY, TURN LEFT TO N2 (128), UTHULI FREEWAY STRAIGHT TO BROOK STREET RANK 68.	EFT R102 AT EMAKETHE 4 INKOSI ALBERT LUTHULI OP TO WINKLESPRUIT, JLI TO BROOK STRRET
	FROM MA DROP, TU DROP, TU RIGHT AD AMANZIM PROSPEC THOMAS LUTHUL, I TURN LEF	TIVE ROUTE. GABHENI TAXI RANK RIGHT SIDIYA HIGHWAY PICK AND DROP, TURI IRN LEFT D300 TO IFRACOM RAILWAY STATION, TURN LEFT R102 DF IRN RIGHT P197 PICK AND DROP, RIGHT P578 OR R603 DROP LEFT N DAMS ROAD AMANZIMTOTI, TURN RIGHT R102 KINGSWAY ROAD, TUF TOTII RAILWAY STATION, PROCEED WITH R102 /KINGSWAYO, ROAD CTON ROAD BECOMING R102, TURN LEFT OLD MAIN ROAD, RIGHT IN LANE-ISIPHINGO RANK. BACK TO N2 NORTHBOUND, TURN LEFT TO LEFT HIMALAYAS ROAD DROP OUT ONLY, TURN RIGHT SOUTH RIGH TM7, RIGHT M5/SARNIA ROAD BECOMING UMBILO ROAD, TURN RIGHT	ROP TURN, LEFT P97 N2 FREEWAY, TURN RN AROUND AT STRAIGHT TO IWABI ROAD, LEFT M4/ INKOSI ALBERT IT SOUTH COAST ROAD, GHT GALE STREET, TURN
12.22	TURN LEF	GABHENI TAXI RANK, TURN LEFT SIDIYA HIGHWAY, TURN RIGHT P1 FT PP78 SHERPSTONE ROAD AND MACLEAN ROAD, RANK AT UMKON JRN ON THE SAME ROUTE.	
12.23	TURN LEF LEFT INW ROAD, TU	TES ARE SAME AS TO DURBAN BUT ISIPHINGO IS THE DESTINATION FT JOYNER ROAD BECOMING JEFFELS ROAD, LEFT JEFFELS ROAD, ABI ROAD, LEFT THOMAS LANE TO THE RANK. OR N2 NORTHBOUND IRN LEFT PROSPECTION ROAD BECOMING R102, TURN LEFT OLD M OAD, ROAD, TURN LEFT THOMAS LANE TO THE RANK AND RETURN	RIGHT OLD MAIN ROAD, D, RURN RIGHT JOYNER AIN ROAD, TURN RIGHT

	transport Department: Transport Province of KwaZulu-Natal		GAZETTE LGKZNG74-2018-JAN REGION: ALL		
	Application Number: APP0095782	2)	Gazette Number: LGKZNG74-2018-JAN		
	Applicant: MW MDLALOSE ID NO. 5805165739084 Association: UMLAZI NORTH TAXI OWNERS ASSOCIATION	4)	Applicant Address: 50 ALEXANDRA AVENUE ISIPINGO RAIL KWA-ZULU NATAL 4031		
	Existing Licence Holder: NOT APPLICABLE ID NO. NOT APPLICABLE	6)	Existing Licence Holder Address: NOT APPLICABLE		
7)	Type of application: NEW OPERATING LICENCE	8)	Operating Licence Number: NOTAVAILABLE		
9)	Vehicle Type: MINIBUS	10)	1 X 13 (SEATED) + 0 (STANDING)		
	Region: NINGIZMU 2				
12.1	FROM UMLAZI DURBAN TO NTABANKULU EASTERN CAPE DIRECT RETURN.				
12.2	FROM UMLAZI TO BENONI DIRECT RETURN				
12.3	FROM UMLAZI SECTION G (GARAGE) TO JOHANN	IESBUR	G AND RETURN		
12.4	FROM UMLAZI TO NEWCASTLE DIRECT RETURN	FROM UMLAZI TO NEWCASTLE DIRECT RETURN			
12.5	FROM UMLAZI TO EMPANGENI				
12.6	FROM UMLAZI TO EMPANGENI				
12.7	FROM UMLAZI (E-SECTION) TO EMPANGENI AND	RETURI	N		
12.8	FORM DURBAN TO GAUTENG OAKLAND PARK DI	RECT R	ETURN		
12.9	FROM UMLAZI V SECTION TO N2, THEN TURN LEF	FT TO N	3 AND STRAIGHT TO WITBANK AND RETURN.		
12.10	FROM UMLAZI SECTION E (DURBAN) TO MTUBAT	UBA (EN	IPANGENI) DIRECT AND RETURN		
12.11	FROM DURBAN TO MPUMALANGA PROVINCE DIR	RECT RE	TUN		
12.12	FROM UMLAZI TO PHONGOLA				
12.13	FROM UMLAZI (DURBAN) TO PHONGOLO				
12.14	DURBAN TO FREE STATE DIRECT RETURN				
12.15	FROM DURBAN TO FREE STATE DIRECT RETURN	l			
12.16	FROM UMLAZI SECTION E (DURBAN) TO BERGV	ILLE			
12.17	FROM UMLAZI SECTION G (DURBAN) TO MADADI	ENI			
12.18	FROM UMLAZI SECTION E (DURBAN) TO BERGVIL	LE			
12.19	FROM UMLAZI (DURBAN) TO NEWCASTLE				
12.20	FROM UMLAZI (DURBAN) TO NEWCASTLE AND F	RETURN			
12.21	FROM DURBAN TO JOHANNESBUG AND RETURN				
12.22	from umlazi (Durban) to blomfontein and return				
12.23	from umlazi (Durban) to Bloemfontein and back				
12.24	from umlazi (Durban) to Bloemfontein and back				
12.25	from section e umlazi (Durban) to Newcastle direct ar	nd return			



12.26

transport

Department: Transport Province of KwaZulu-Natal

from umlazi section e (Durban) to Newcastle and return

GAZETTE LGKZNG74-2018-JAN REGION: ALL

12.27	from umlazi (Durban) to Soweto (Johannesburg) and return
12.28	FROM UMLAZI TO KWAMHLANGA MPUMALANGA DIRECT AND RETURN.
12.29	from umlazi b section (Durban) to newcastle
12.30	FROM UMLAZI (DURBAN) TO BLOEMFONTEIN
12.31	FROM UMLAZI (DURBAN) TO BLOEMFONTEIRN
12.32	FROM UMLAZI (DURBAN) TO BLOEMFONTEIN
12.33	from umlazi a 798 (Durban) to Soweto (diepkloof)
12.34	FROM APPROVED TAXI RANK UMLAZI STATION NORTH SIDE ALONG SOKESIMBONE ROAD, TURN LEFT INTO KING DINGANE LEFT INTO SIBUSISO MDAKANE ROAD BECOMING ROAD R1902, PICK AND 'DROP, TURN LEFT INTO PRINCE MCWAYIZENI AND TURN LEFT INTO ISIPINGO OLD MAIN ROAD LEFT TO APPROVED TAXI RANK AT ALEXANDRA ROAD, LEFT INTO CHURCH LANE, TURN RIGHT INTO NWABI ROAD BACK TO ISIPINGO OLD MAIN ROAD AND PROCEED TO UMLAZI TAXI RANK ALONG THE SAME ROUTE IN REVERSE.
12.35	CHARTER SERVICE FROM UMLAZI NORTH TAXI RANK TO POINTS WITHIN THE PROVINCE OF KWAZULU NATAL AND RETURN. (NB ONLY FOR INDEFINITE PERMITS / OL)
12.36	CONDITIONS 1. ALL PASSENGERS WILL BE PICKED UP AND DROPPED OFF IN AREAS DESIGNATED BY THE MUNICIPALITY FOR SUCH PURPOSES2. NO PICK UP OF PASSENGERS WILL BE EFFECTED IN AREAS WHICH DO NOT FALL UNDER THE JURISDICTION OF THE ASSOCIATION SAVE PASSENGERS WHO ARE BEING CONVEYED DIRECTLY TO THE STARTING POINT3. ENTRY OR RANKING ON PRIVATE PROPERTY IS NOT PERMITTED WITHOUT THE WRITTEN PERMISSION OF THE LANDLORD, A COPY OF WHICH MUST BE SUPPLIED TO THE BOARD.4. WITHOUT HAVING ENTERED INTO AN AGREEMENT WITH OTHER OPERATORS ON A COMMON ROUTE AS CONTEMPLATED SECTION 88(2)(B) OF ACT 22 OF 2000, THE PICKING UP OR SETTING DOWN OF PASSENGERS ON SUCH ROUTE IS NOT PERMITTED. A COPY OF SUCH AGREEMENT MUST BE SUPPLIED TO THE BOARD.5. AT RANKS, WHETHER ON STREET OR OFF STREET, ONLY THE TAXIS THAT CAN BE ACCOMMODATED IN THE DEMARCATED AREA MAY OCCUPY THE RANK. EXCESS VEHICLES MUST HOLD ELSEWHERE.6. NO PICKING UP OR SETTING DOWN DOWN OF PASSENGERS PERMITTED ON ROUTE 5 ALONG THE WESTERN FREEWAY (N3) AND THE M13 EITHER WAY.
12.37	FROM APPROVED TAXI RANK UMLAZI STATION NORTH SIDE SOKESIMBONE TURN LEFT KING DINGANE BORABORA TURN AROUND BACK TO KING DINGANE LEFT SIBUSISO MDAKANE ROAD BECOMING ROAD R1902 PICK 'N DROP TURN LEFT MANGOSUTHU HIGHWAY PICK 'N DROP PRINCE MSHIYENI MEMORIAL HOSPITAL TURN LEFT TO R102 UMBILO ROAD, BEREA ROAD AND PROCEED INTO AND ALONG THE WESTERN FREEWAY (N3) TURN LEFT INTO M13 AND TURN LEFT INTO RICHMOND ROAD, TURN RIGHT INTO ALEXANDRA ROAD, CLARK ROAD RIGHT INTO MOSS ROAD RIGHT INTO ALEXANDRA ROAD TO APPROVED TAXI STOP IN SWANFIELD ROAD, WESTMED, AND RETURN ALONG THE SAME ROUTE TO UMLAZI NORTH TAXI RANK IN REVERSE.
12.38	FROM APPROVED TAXI RANK UMLAZI STATION NORTH SIDE SOKESIMBONE ROAD TURN LEFT KING DINGANE, BORABORA ROAD TURN AROUND BACK INTO KING DINGANE LEFT INTO SIBUSISO MDAKANE ROAD BECOMING ROAD R1902 PICK 'N DROP, TURN LEFT INTO PRINCE MCWAHYENZI AND TURN LEFT INTO ISIPINGO OLD MAIN ROAD, TURN RIGHT INTO RANA ROAD, TURN RIGHT INTO R102 TURN LEFT INTO PROSPECTION INDUSTRIAL AREA, PICK - UP AND SET DOWN AND RETURN TO UMLAZI NORTH TAXI RANK ALONG THE SAME ROUTE IN REVERSE.

		transport		GAZETTE
Sh		Department:		LGKZNG74-2018-JAN
and and a second	ALLE SALM	Transport Province of KwaZulu-Natal		REGION: ALL
12.39	KING DIN R1902 PIC MEMORIA MOORE R ALONG W SHEPSTC	GANE BORABORA TURN AROUN CK N' DROP LEFT INTO MANGOS AL HOSPITAL, BACK TO MANGOS ROAD RIGHT INTO WARWICK AVI /EST STREET RIGHT INTO POINT	ATION NORTH SIDE INTO SOKESIM D TO KING DINGANE, LEFT INTO S UTHU HIGH WAY PICK 'N DROP LE UTHU HIGHWAY, LEFT INTO R102, ENUE, TURN RIGHT TO WEST STRE ROAD RIGHT INTO FISHER STREE REET, RIGHT INTO FIELD STREET, REET RANK.	IBUSISO MDAKANE ROAD FT INTO PRINCE MSHIYENI RIGHT INTO M4, LEFT INTO EET DROP PASSENGERS ET, RIGHT INTO
	OR			
			ELL STREET, LEFT INTO LEOPOLE BEHIND THE ENGLISH MARKET, A	
	RETURN			
	INTO MAF	RKET ROAD, INTO WILLIAMS ROA	INTO RUSSELL STREET, LEFT INT AD, LEFT INTO MOORE ROAD, INTO ALONG THE FORWARD ROUTE I	D INKOSI ALBERT LUTHULI
	INTO MOO	ORE ROAD, INTO INKOSI ALBER	T INTO WEST STREET, RIGHT INT LUTHULI FREEWAY (M4), AND PR O PICKING UP OF PASSENGERS II E OUTWARD JOURNEY.	OCEED TO UMLAZI ALONG
12.40	DINGANE R1902, Pl SARNIA R	, BORABORA TURN TO KING DIN CK 'N DROP, JOINING SOUTH CO	ATION NORTH SIDE SOKESIMBONE GANE INTO SIBUSISO MDAKANE F DAST ROAD, EDWIN SWALES VC DI TURN UMBILO ROAD RIGHT TURN D TAXI STOP IN DALTON ROAD.	ROAD BECOMING ROAD RIVE, M7 RIGHT INTO
	RETURN	l.		
	ROAD, IN HIGHWAY	TO EDWIN SWALES VC DRIVE (N (M30), RIGHT INTO ROAD 1902	WILLIAMS ROAD, INTO SYDNEY R 17), RIGHT INTO SOUTH COAST RO NTO SIBUSISO MDAKANE AND PR IK AT UMLAZI STATION NORTH SIE	AD, INTO MANGOSUTHU OCEED AS PER FORWARD
12.41	DURBAN	(KZN), INTO MOORE ROAD, JOIN	L TECHNIKON CORNER SMITH STI ING M4, BECOMING N2, PROCEED RETURN USING THE SAME ROUTE	ING ŴITH R61, TURN LEFT
12.42	FROM UN	ILAZI TO QWAQWA (PETSANE) D	IRECT AND RETURN.	
12.43	FROM UN	ILAZI TO UMTATA AND RETURN		
12.44	FROM DU	JRBAN TO BLOEMFONTEIN DIRE	CT RETURN	
12.45	FROM DU	RBAN TO PAUL PIETERSBURG I	DIRECT AND RETURN	
12.46	FROM UN	ILAZI (DURBAN) TO UMKOMAAS	(DUDUDU)	
12.47	FROM UN	ILAZI, DURBAN TO UMKOMASS,	DUDU	
12.48	FROM UN	ILAZI, DURBAN TO UMZIMKHULU		
12.49	FROM UN	ILAZI (DURBAN) TO UMZIMKHUL	J	
12.50	DURBAN	TO NEWCASTLE DIRECT RETUR	N	

			transport Department: Transport Province of KwaZulu-Natal		GAZETTE LGKZNG74-2018-JAN REGION: ALL
1)	Ар	plication N	Number: APP0095994	2)	Gazette Number: LGKZNG74-2018-JAN
3)	ĪD	NO . 73031	E MNGUNI 45484086 UMNGENI TAXI ASSOCIATION	4)	Applicant Address: 186 VICTORIA EMBARKMENT 1014 ARNLEY COURT DURBAN
					4001
5)			ence Holder: NOT APPLICABLE APPLICABLE	6)	Existing Licence Holder Address: NOT APPLICABLE
7)	Ту	pe of appli	ication: NEW OPERATING LICENCE	8)	Operating Licence Number: NOTAVAILABLE
9)	Ve	hicle Type	: MINIBUS TAXI	10)	1 X 9-16 (SEATED) + 0 (STANDING)
11)	Re	gion: DUR	BAN CENTRAL		
12.1		RETURN	JOURNEY:		
		RIGHT IN WARWICI	TO QUEEN STREET, RIGHT INTO RUSSEL S	STREE	INTO UMGENI ROAD, INTO SOLDIERS WAY, ET, LEFT INTO LEOPOLD STREET, RIGHT INTO ITO MARKET ROAD, AND PROCEED TO THE
12.2	2	FOWARD	JOURNEY:		
		STREET,			TO WARWICK AVENUE, RIGHT INTO ALICE D, INTO NORTH COAST ROAD, RIGHT INTO
12.3	;	FORWAR	D JOURNEY: START-MARKET ROAD		
			STREET, INTO UMNGENI ROAD, RIGHT INTO		/ENUE, RIGHT INTO ALICE STREET, LEFT INTO ERSITE AVENUE, RIGHT INTO KOZI PLACE AND
12.4	•	RETURN	JOURNEY:		
		WAY, RIG INTO WAF		SSELS	AD, INTO UMGENI ROAD, INTO SOLDIERS STREET, LEFT INTO LEOPOLD STREET, RIGHT HT INTO MARKET ROAD, AND PROCEED TO

			transport Department: Transport Province of KwaZulu-Natal		GAZETTE LGKZNG74-2018-JAN REGION: ALL
1)	Ар	plication N	Number: APP0095996	2)	Gazette Number: LGKZNG74-2018-JAN
3)	Ъ	plicant: SI NO. 77090 sociation:		4)	Applicant Address: DANTONS MEN HOSTEL ROOM T4 DURBAN 4001
5)			nce Holder: NOT APPLICABLE APPLICABLE	6)	Existing Licence Holder Address: NOT APPLICABLE
7)	Ту	pe of appli	ication: NEW OPERATING LICENCE	8)	Operating Licence Number: NOTAVAILABLE
9)	Ve	hicle Type	: MINIBUS TAXI	10)	1 X 9-16 (SEATED) + 0 (STANDING)
11)	Re	gion: DUR	BAN CENTRAL		
12.1		RETURN	JOURNEY:		
		RIGHT IN WARWICH	TO QUEEN STREET, RIGHT INTO RUSS	EL STREE	INTO UMGENI ROAD, INTO SOLDIERS WAY, ET, LEFT INTO LEOPOLD STREET, RIGHT INTO NTO MARKET ROAD, AND PROCEED TO THE
12.2		FOWARD	JOURNEY:		
		STREET,			ITO WARWICK AVENUE, RIGHT INTO ALICE D, INTO NORTH COAST ROAD, RIGHT INTO
12.3		FORWAR	D JOURNEY: START-MARKET ROAD		
			STREET, INTO UMNGENI ROAD, RIGHT		VENUE, RIGHT INTO ALICE STREET, LEFT INTO ERSITE AVENUE, RIGHT INTO KOZI PLACE AND
12.4		RETURN	JOURNEY:		
		WAY, RIG INTO WAF	HT INTO QUEEN STREET, RIGHT INTO	RUSSEL S	DAD, INTO UMGENI ROAD, INTO SOLDIERS STREET, LEFT INTO LEOPOLD STREET, RIGHT GHT INTO MARKET ROAD, AND PROCEED TO

			transport Department: Transport Province of KwaZulu-Na				GAZETTE LGKZNG74-2018-JAN REGION: ALL
1)	Ар	plication N	lumber: APP0095997		2)	Gazette Number: LG	KZNG74-2018-JAN
3)	ю	plicant: No NO. 81050 sociation:		ATION	4)	Applicant Address: S 589 RD UMLAZI KWAZULU NATAL 4031	
5)			nce Holder: NOT APPLIC APPLICABLE	ABLE	6)	Existing Licence Hol NOT APPLICABLE	der Address:
7)	Ту	pe of appli	cation: NEW OPERATING	G LICENCE	8)	Operating Licence N	umber: NOTAVAILABLE
9)	Ve	hicle Type	: MINIBUS TAXI		10)	1 X 9-16 (SEATED) +	0 (STANDING)
11)	Re	gion: DUR	BAN CENTRAL				
12.1		RETURN	JOURNEY:				
		RIGHT IN WARWICł	ZI PLACE, LEFT INTO IN TO QUEEN STREET, RIG K AVENUE, RIGHT INTO A K ON MARKET ROAD.	HT INTO RUSSEL	STREE	ET, LEFT INTO LEOPO	LD STREET, RIGHT INTO
12.2		FOWARD	JOURNEY:				
		STREET,	ROAD, RIGHT INTO LEOF LEFT INTO ALBERT STRI TH COAST ROAD AND R	EET, INTO UMGEN			
12.3		FORWAR	D JOURNEY: START-MA	RKET ROAD			
							ALICE STREET, LEFT INTO HT INTO KOZI PLACE AND
12.4		RETURN	JOURNEY:				
		WAY, RIG INTO WAF	TH COAST ROAD, LEFT I HT INTO QUEEN STREE RWICK AVENUE RIGHT IN RANK ON MARKET ROA	T, RIGHT INTO RU NTO ALICE STREE	SSEL	STREET, LEFT INTO L	EOPOLD STREET, RIGHT

			transport Department: Transport Province of KwaZulu-Natal			GAZETTE LGKZNG74-2018-JAN REGION: ALL
1)	Арр	olication N	Number: APP0095998	2)	Gazette Number: LG	KZNG74-2018-JAN
3)	ID N	IO. 71040	S MAKHATHINI 70303089 ESIKHAWINI TAXI ASSOCIATION	4)	Applicant Address: PO BOX 2518 ESIKHAWINI 3887	
5)			ence Holder: SC MAKHATHINI 75715086	6)	Existing Licence Hol 562 JEPPE STREET JEPPES TOWN JOHANNESBURG KWA-ZULU NATAL 2001	der Address:
7)		e of appli ERATING	ication: DECEASED TRANSFER AND NEW LICENCE	8)	Operating Licence N	umber: LKNKZN018209
9)			: MINIBUS	10)	1 X 14 (SEATED) + 0	(STANDING)
· ·		jion: UTH				
12.1		ROUTE 1. ESIKHAW	INI TO RICHARDSBAY			
12.2	c (t	Depart Esikhawini Taxi Rank, turn left into Mthomboni Road, right into Mdlebe Mpuma (east), into Meloni (P106) carry straight down the B10 (P106), past Madlankala, turn right into R34 (John Ross Parkway), turn left West Central Arterial carry straight into Bullion Boulevard, then turn left into Taxi City Rank Richardsbay, return along the same route				
	E S A r	Depart Esi straight do Allee, 100 Allee, off lo	INI TO RICHARDSBAY via Alton ikhawini Rank, left into Mthomboni Road, right wn the B10 (P106), past Madlankala, turn righ metres away from the road, off loading at bus pading at Amalgamated, Engine Garage, Ikhw eft into Bullion Boulevard and turn left into Tax	t into F stop (I ezi dep	R34 (John Ross Parkwa Maringini), return back s port Bell, Shell Garage,	ay), turn right into Alumina straight across Alumina ZCBF, Dollar Drive, turn
12.3	E [a F E i	ROUTE 3. ESIKHAWINI TO EMPANGENI RAIL Depart Esikhawini Rank, turn left into Mthomboni Road, carry straight into D1567, turn right into N2 (freeway), turn left into R34 (John Ross Parkway), straight into Tanner Road, off loading at Kentucky, Post Office, Emric Motors and turn left into B Rank, off loading then turn into Main Road, turn left and right Grantham Highway, back into R34, turn right into Maxwell Street, then left into Lot 63 Taxi Rank, turn right into N2 (Ngoya x Roads) straight to Empangni Circle, left into Tanner Road, then right into B-Rank, turn right into Tanner Road, turn left into R34, right into Maxwell Street, left into Lot 63, taxi rank Empangeni and return along the same route				
12.4	E E F	ROUTE 4. ESIKHAWINI TO EMPANGENI LOT 63 Depart Esikhawini Rank, turn left into Mthomboni Road, straight into D1567, turn right into N2, left into R34 (John Ross Parkway), straight into Main Road, off loading at Speedy, turn left into President Swart Avenue, off loading at Central Park, Total Garage, turn right into Maxwell Street, then left into Lot 63 Taxi Rank Empangeni and return along the same route				
12.5	E [[r	Depart Esi D887 to M right into F	INI (MPEMBENI) TO RICHARDSBAY ikhawini Taxi Rank, turn right into Mthomboni I pembeni (Lexon tea room), turn back along Da R34 (John Ross Parkway), turn left into West C Ixi City Rank Richardsbay, along the same rou	387, st entral	raight down the B10 (F	106), past Madlankala, turn

	transport Department: Transport Province of KwaZulu-Natal	GAZETTE LGKZNG74-2018-JAN REGION: ALL
12.6	ROUTE 6. ESIKHAWINI (PORT DUNFORD) TO EMPANGENI Depart Esikhawini Rank to Port Dunford, along D537 to kwaMoli tea room and turr D1597, straight to Masongo X Roads, turn left into Mdlebe Mpuma, right into Melou the B10 (P106), past Madlankal, turn left into R34 (John Ross Parkway), turn left in Kentucky, Post Office, Emric Motors, left into B-Rank, back into Main Road, left an turn right into Maxwell Street, then left into Lot 63 Taxi Rank Empangni, and return	ni (P106), carry straight down nto Tanner Road, offloading at id right into Grantam Highway,
12.7	ROUTE 7. ESIKHAWINI TO DURBAN Depart Esikhawini Rank, carry straight into D1567, turn left into N2 Freeway, carry Argyle Road, turn left into Umgeni Road, turn right into Leopold Street, off loading to Market Street, off loading at Berea New Market Durban, return along the same r	at Durban Station, carry straight
12.8	ROUTE 00 CONDITIONS:	
	1.PASSENGERS MAY BE PICKED UP AND/OR SET DOWN ONLY AT DESIGNA TAXI RANK OR TAXI STOP, WHICH SHALL EXCLUDE BUS STOPS.	ATED
	2.ENTRY OR RANKING ON PRIVATE PROPERTY IS NOT PERMITTED WITHO WRITTEN PERMISSION OF THE LANDLORD, A COPY OF WHICH MUST BE SUPPLIED TO THE BOARD.	UT
	3.WITHOUT HAVING ENTERED INTO AN AGREEMENT WITH OTHER OPERAT ON A COMMON ROUTE, AS CONTEMPLATED BY SECTION 88(2)(B) OF ACT 22 OF 2000, THE PICKING UP OR SETTING DOWN OF PASSENGERS ON SUCH ROUTE IS NOT PERMITTED. A COPY OF SUCH AGREEMENT MUST E SUPPLIED TO THE BOARD.	
	4.AT RANKS, WHETHER ON – STREET OR OFF – STREET, ONLY THE TAXIS THAT CAN BE ACCOMODATED IN THE DEMARCATED AREA MAY OCCUPY RANK, EXCESS VEHICLES MUST HOLD ELSEWHERE AT DESIGNATED HOLDING AREAS.	
	5.RANK PERMITS OR LETTERS OF AUTHORITY MUST BE PRODUCED IN RESPECT OF ALL RANKS IN MUNICIPAL AREAS, IN PARTICULAR MAJOR TOWNS AND CITIES AND IN PARTICULAR INTER-PROVINCIAL DESTINATIONS.	
	6.THE ALLOCATION OF ANY ROUTE OR PORTION OF A ROUTE IS SUBJECT TO THE CONDITION THAT IT HAS BEEN APPROVED AND ALLOCATED IN GOOD FAITH AND THAT SUCH ROUTE WILL BE INVALID SHOULD IT TRANSPIRE THAT THE ROUTE OR PORTION THEREOF WILL, OR HAS CAUSED CONFLICT DUE TO IT HAVING BEEN APPROVED BASED ON INCORRECT OR FALSE INFORMATION SUPPLIED TO THE BOARD OR AS A RESULT OF AN ERROR. IN SUCH INSTANCE THE OPERATING LICENCE MUST BE RETURNED TO THE BOARD FOR CORRECTION.	
	7.THE VEHICLE MUST BE COVERED BY MOTOR VEHICLE INSURANCE AS W AS PERSONAL LIABILITY INSURANCE	/ELL

			transport Department: Transport Province of KwaZulu-Na	_ tal			GAZETTE LGKZNG74-2018-JAN REGION: ALL
1)	Ар	plication N	lumber: APP0095999		2)	Gazette Number: LG	KZNG74-2018-JAN
3)	ID	plicant: SANO. 72052 Sociation:		TION	4)	Applicant Address: P O BOX 26 BERGVILLE KWAZULU NATAL 3350	
5)	Existing Licence Holder: NOT APPLICABLE ID NO. NOT APPLICABLE		ABLE	6)	Existing Licence Ho NOT APPLICABLE	lder Address:	
7)	Ту	pe of appli	cation: NEW OPERATING	LICENCE	8)	Operating Licence N	umber: NOTAVAILABLE
9)	Ve	hicle Type	: MINIBUS TAXI		10)	1 X 9-16 (SEATED) +	0 (STANDING)
11)	Re	gion: DUR	BAN CENTRAL				
12.1		RETURN	JOURNEY:				
		RIGHT IN WARWICH	ZI PLACE, LEFT INTO INT TO QUEEN STREET, RIGH (AVENUE, RIGHT INTO A K ON MARKET ROAD.	IT INTO RUSSEL	STREE	ET, LEFT INTO LEOPC	LD STREET, RIGHT INTO
12.2		FOWARD	JOURNEY:				
		STREET,	ROAD, RIGHT INTO LEOP LEFT INTO ALBERT STRE TH COAST ROAD AND RE	ET, INTO UMGEN			
12.3		FORWAR	D JOURNEY: START-MAP	RKET ROAD			
							ALICE STREET, LEFT INTO HT INTO KOZI PLACE AND
12.4		RETURN	JOURNEY:				
		WAY, RIG INTO WAF	TH COAST ROAD, LEFT II HT INTO QUEEN STREET RWICK AVENUE RIGHT IN RANK ON MARKET ROAI	, RIGHT INTO RU	SSEL	STREET, LEFT INTO L	EOPOLD STREET, RIGHT

		transport Department: Transport Province of KwaZulu-Natal		GAZETTE LGKZNG74-2018-JAN REGION: ALL	
1)	Application I	Number: APP0096030	2)	Gazette Number: LGKZNG74-2018-JAN	
3)	ID NO. 69112	D SIKHOSANE 85443083 MSHIYENI AND B-RANK	4)	Applicant Address: 26 RAMDAS ROAD ISIPINGO KWA-ZULU NATAL 4110	
5)	Existing Lice ID NO. NOT /	ence Holder: NOT APPLICABLE APPLICABLE	6)	Existing Licence Holder Address: NOT APPLICABLE	
7)	Type of appl	ication: NEW OPERATING LICENCE	8)	Operating Licence Number: NOTAVAILABLE	
9)	Vehicle Type	: MINIBUS	10)	1 X 13 (SEATED) + 0 (STANDING)	
11)	Region: NING	GIZMU 1			
12.1	1. ISIPING WHICH IS THOMAS T JUNCTI HIGHWAY ACCESS THE GAT	AVENUE, 1ST TURN RIGHT WHICH IS CHU ON, AND TURN RIGHT INTO PRINCE MCW/ ⁷ . START TO DROP OFFF AND ALL STOPS ROAD TO PRINCE MSHIYENI HOSPITAL, AI	UPER ICH IS RCH L AYIZEI TO MS ND DR LONG	S THOMAS AVENUE, 1ST TURN RIGHT WHICH I LANE, LEFT INTO ISIPINGO OLD MAIN ROAD TO INI DRIVE AND LEFT INTO MANGOSUTHU SHIYENI HOSPITAL AND TURN LEFT INTO ROP OFF AT HOSPITAL AT RANK OUTSIDE OF IS THE FORWARD ROUTE IN REVERSE, AND	

		transport Department: Transport Province of KwaZulu-Natal			GAZETTE LGKZNG74-2018-JAN REGION: ALL
1)	Application N	lumber: APP0096080	2)	Gazette Number: LGk	(ZNG74-2018-JAN
3)	Applicant: MI ID NO. 64123 Association:		4)	Applicant Address: G9 NTUZUMA T/SHIP P O KWAMASHU 4389	
5)	Existing Lice ID NO. NOT A	nce Holder: NOT APPLICABLE PPLICABLE	6)	Existing Licence Hold NOT APPLICABLE	der Address:
7)	Type of appli	cation: NEW OPERATING LICENCE	8)	Operating Licence Nu	umber: NOTAVAILABLE
9)	Vehicle Type	MINIBUS	10)	1 X 15 (SEATED) + 0 ((STANDING)
11)	Region: GRE	ATER NORTH			
12.1	-	PROVED TAXI RANK IN NTUZUMA TO POIN			OF KZN ONLY. NO
12.2	ROAD INT ROAD ALC	LDIER'S WAY TAXI RANK RIGHT INTO FIEL O NORTH COAST ROAD INTO KWAMASHL DNG NTUZUMA ACCESS ROAD RIGHT INTO NY OF THE INNER CIRLE ROUTES WITHIN	j higf D ithe	IWAY (M25) LEFT INTC ENDELE DRIVE AND PF	NTUZUMA ACCESS
	FROM CENTENARY ROAD TAXI RANK RIGHT INTO MARKET ROAD LEFT INTO ALICE STREET LEFT IN ALBERT STREET INTO UMGENI ROAD INTO NORTH COAST ROAD INTO KWAMASHU HIGHWAY (M25) AND PROCEED TO THE END POINT ALONG ROUTES IN 5.1 ABOVE.				
	CANONGA LEOPOLD	LDIER'S WAY TAXI RANK RIGHT INTO FIEL ATE ROAD OR FROM CENTENARY ROAD T STREET INTO CANONGATE ROAD INTO T MASHU HIGHWAY (M25) AND PROCEED T	AXI R	ANK RIGHT INTO MAR ESTERN FREEWAY (N	KET ROAD RIGHT INTO 3) INTO THE N2 LEFT
12.3	(S) 1 TO 4 COAST RO OR RIGHT	ENDELE DRIVE TAXI RANK NEAR KWANO ABOVE INTO NTUZUMA ACESS ROAD RIG DAD INTO UMGENI ROAD (PROCEED TO S INTO LEOPOLD STREET STREET RIGHT I CEED TO CENTENARY ROAD TAXI RANK.	GHT IN	TO KWAMASHU HIGH	NAY (M25) INTO NORTH DIER'S WAY TAXI RANK
	INNER CIF (M25) RIG	ENDELE DRIVE TAXI RANK NEAR KWANO RCLE ROUTES WITHIN NTUZUMA AS PER I HT INTO THE N2 LEFT INTO INANDA ROAI DAST ROAD AND PROCEED TO THE END I	ROUT D (M2 ⁻	ES 1 TO 4 ABOVE INTO I) INTO SEA COW LAKI	KWAMASHU HIGHWAY
	INTO INAN	E STATING POINT IN 1.1 ABOVE INTO KWA NDA ROAD (M21) OFF RAMP LEFT INTO UM D TO THE END POINTS AS IN 1.1			
	N2 LEFT II PROCEED	E STARTING POINT IN 1.1 ABOVE INTO KW NTO THE N3 ALONG THE N3 INTO OLD DU O TO CENTENARY ROAD TAXI RANK OR IN O TO SOLDIER'S WAY TAXI RANK.	TCH F	ROAD (LEFT INTO CEN	TENARY ROAD AND
	ROAD INT RIGHT INT SOLDIER'S WAY TAXI	E STARTING POINT IN 1.1 ABOVE INTO KW O UMGENI ROAD LEFT INTO ARGYLE ROA TO BAY TERRACE RIGHT INTO STANGER S S WAY RIGHT INTO QUEEN STREET RIGHT RANK OR INTO LEOPOLD STREET RIGHT CEED TO CENTENARY ROAD TAXI RANK.	AD RIG STREE T INTC	GHT INTO BRICKHILL R T LEFT INTO ORDNAN FIELD STREET AND F	OAD INTO POINT ROAD ICE ROAD LEFT INTO PROCEED TO SOLDIER'S

		transport Department: Transport Province of KwaZulu-Nata	al	GAZETTE LGKZNG74-2018-JAN REGION: ALL
12.4	ANY OF T LEFT INT N2 ALON JOHNS A	THE INNER CIRCLE ROUTE O NTUZUMA ACCEDD ROA G THE N2 LEFT INTO INAN	HENDELE DRIVE NEAR KWANOZAZA SHU S 1 TO 4 WITHIN NTUZUMA TOWNSHIP A D RIGHT INTO KWAMASHU HIGHWAY (M DA ROAD (M21) OFF RAMP RIGHT INTO U IAIN ROAD LEFT INTO MOODIE STREET ON HILL STREET.	ALONG ITHENDELE DRIVE 1/25) TURN RIGHT INTO THE UMGENI ROAD (M19) INTO ST
	ALONG T	HE N2 INTO THE N3 INTO	E ALONG THE ROUTES INDICATED ABO' THE M13 RIGHT INTO OLD MAIN ROAD R ICEED TO THE END POINT ON HILL STRI	IGHT INTO MOODIE STREET
	ROAD (M REGENT ROAD RIG INTO KYA	19) ALONG THE M19 RIGH STREET RIGHT INTO CHEI GHT INTO OLD MAIN ROAD ALAMI ROAD INTO CIRCUIT EXANDER ROAD LEFT INTO	E ALONG THE ROUTES INDICATED ABOY I INTO OTTO VOLEK ROAD LEFT INTO S SEA AVENUE LEFT INTO CHELSEA AVE RIGHT INTO TRAFFORD ROAD LEFT IN ROAD LEFT INTO MALCOLM ROAD LEF OLD MAIN ROAD RIGHT INTO MOODIE XI RANK ON HILL STREET.	HEPSTONE ROAD LEFT INTO NUE LEFT INTO ESCOM TO HILLCLIMB ROAD LEFT T INTO ALBERT ROAD LEFT
12.5	FROM TH ALONG A DRIVE LE HIGHWAY INTO TAM RAMP TO PROCEE	NY OF THE INNER CIRCLE EFT INTO NTUZUMA ACCES Y RIGHT INTO INTO M41 LE VAGER WAY RIGHT INTO L) THE M4 RIGHT INTO ARG D TO THE RANK (S) AS PEF	A) NDELE DRIVE TAXI RANK)NEAR KWANOZ ROUTES 1 TO 4 WITHIN NTUZUMA TOW SS ROAD INTO INDUSTRIAL PARK ROAD FT INTO UMHLANGA ROCKS DRIVE INTO AGOON DRIVE RIGHT INTO LIGHT HOUS YLE ROAD LEFT INTO UMGENI ROAD LE R ANY OF THE ROUTES (1.1 TO 1.5) ALTE INTO THE M41 AND PROCEED AS PER T	INSHIP ALONG ITHENDELE LEFT INTO PHOENIX O LIGHTHOUSE ROAD LEFT E ROAD LEFT INTO AN ON IFT INTO UMGENI ROAD AND ERNATIVE ROUTE ALONG
12.6	NTUZUM	A TO VERULAM		
	ALONG A LEFT INT INTO R10	NY OF THE INNER CIRCLE O NTUZUMA ACCESS ROA 22 PASS WHITE HOUSE SH	NDELE DRIVE TAXI RANK) NEAR KWANO ROUTES WITHIN NTUZUMA TOWNSHIP D RIGHT INTO KWAMASHU HIGHWAY (M OPPING CENTRE ALONG R102 RIGHT IN O AN APPROVED TAXI RANK ON IRELAN	ALONG ITHENDELE DRIVE 125) ALONG THE M25 LEFT ITO WICK STREET LEFT INTO
	ALONG T		NTO NTUZUMA ACCESS ROAD INTO IND O R102 AND PROCEED TO VERULAM AS	
			PASSENGERS ON PHOENIX HIGHWAY.	
12.7	NTUZUM	A INNER CIRCLE AND NTU	ITHENDELE DRIVE TAXI RANK NEAR ENG ZUMA ACCESS ROAD PICK AND DROP A ARD TURN RIGHT TO IQOLA ROAD STRA	ND RETURN NTUZUMA
	STREET TO BHEJ LANE TU	TURN LEFT IBULULU AVEN ANE STREET , TURN RIGH RN RIGHT UNOGWAJA STF	ISIMBA AVENUE, TURN LEFT UFUDU, TU IUE TURN RIGHT IMVUMI CRESCENT TU T INGWE LANE, TURN RIGHT INGWE LAN REET DOWN TO BRIDGE CITY PARKING PICK AND RETURN ALONG THE SAME F	RN RIGHT AT THE ROBOT NE, TURN RIGHT IMBABALA TURN RIGHT INKUNZANA



transportDepartment:

GAZETTE LGKZNG74-2018-JAN

Transport **Province of KwaZulu-Natal**

REGION: ALL

12.8 KWAMASHU TO NTUZUMA

FROM KWAMASHU MAIN TAXI RANK ON MALANDELA ROAD, INTO BHEJANE ROAD, LEFT INTO NYALA ROAD, INTO ITHENDELE DRIVE AND PROCEED TO THE INNER CIRCLE ROUTES WITHIN NTUZUMA AND TO THE RANK ON ITHENDELE DRIVE NEAR BHEKUZULU DRIVE. 6.1.1 ALTERNATIVE ROUTE FROM KWAMASHU MAIN TAXI RANK ON MALANDELA ROAD, INTO BHEJANE ROAD, LEFT INTO NYALA ROAD, INTO UNDIYAZANA GROVE, INTO INGCEBO DRIVE, RIGHT INTO IBHUCU DRIVE, RIGHT INTO UMBHALANE, RIGHT INTO IHOBHE AVENUE, LEFT INTO ITHENDELE DRIVE AND PROCEED TO THE INNER CIRCLE ROUTES WITHIN NTUZUMA TAKE-OUT AND TO THE END POINT ON ITHENDELE DRIVE NEAR BHEKUZULU DROVE. 6.2. BESTER'S TAXI RANK TO NTUZUMA FROM BESTER'S TAXI RANK, LEFT INTO NTUZUMA ACCESS ROAD, RIGHT INTO ITHENDELE DRIVE AND PROCEED TO ANY OF THE INNER CIRCLE ROUTE(S) 1 TO 4 ABOVE, AND TO THE END POINT ON ITHENDELE DRIVE AND BHEKUZULU DRIVE TAXI RANK. 6.3. KWAMASHU CROSSROADS TO NTUZUMA FROM KWAMASHU CROSSROADS TAXI RANK, LEFT INTO MALANDELA ROAD, LEFT INTO KWAMASHU HIGHWAY (M25), LEFT INTO NTUZUMA ACCESS ROAD, RIGHT INTO ITHENDELE DRIVE AND PROCEED TO ANY OF THE INNER CIRCLE ROUTE(S) 1 TO 4 ABOVE, UNTIL THE END POINT ON ITHENDELE NEAR BHEKUZULU DRIVE TAXI RANK.

		transport Department: Transport Province of KwaZulu-Natal		GAZETTE LGKZNG74-2018-JAN REGION: ALL
1)	Application	Number: APP0096085	2)	Gazette Number: LGKZNG74-2018-JAN
3)	Applicant: ID NO. 5703 Association OWNERS A	3150606089 n: CLERMONT AND KWADABEKA TAXI	4)	Applicant Address: 4 PETRIA AVENUE WYEBANK KWAZULU NATAL 3610
5)	Existing Lie ID NO. 5417	cence Holder: KM ZULU 1205277084	6)	Existing Licence Holder Address: 598 INKANYEZI ROAD CLERNAVILLE KWAZULU NATAL KWA-ZULU NATAL 3610
7)	OPERATIN	DIICATION: DECEASED TRANSFER AND NEW	8)	Operating Licence Number: LKNKZN0122662
9)		be: MINIBUS	10)	1 X 13 (SEATED) + 0 (STANDING)
11) 12.1	`	IRBAN WEST		
12.2	 Kwa-Dabeka A to Durban From Kwa-dabeka A Taxi Rank, passing KK Hostel turn left into North Road, turn right into 3rd Avenue join Dinkelman Road, joining Otto Volek Road,join Stapleton Road, join M13, join N3 turn right into Western Freeway, turn right into Grey Street turn left into West Street, turn left into Aliwal Street, turn left into Pine Street, turn right into Russel Street, turn left into Leopold Street, to City market, University Avenue turn right into Rank No. 231 Warwick Avenue and return with Warwick Avenue turn left into Cannongate Road along N3 off ramp and using the same route in the opposite direction and proceed to Kwa-Dabeka "A" Taxi Rank. Route 8 A Clermont to Durban and return From Clermont Taxi Rank turn right into Clermont Road, join Posselt Road,turn left into Otto Volek Road Join Stapleton Road, turn right into M13 join N3,Western Free Way, turn right into Grey Street,turn left into West Street,turn left into Aliwal Street,turn left into Pine Street,turn right into Russel Street, turn left into Leopold Street, 			
12.3	 join Market Street, University Avenue turn right into Rank No.231 Warwick Avenue and return with Warwick Avenue, turn left into Cannongate Road onto N3 off Ramp and use same route to Clermont Taxi Rank. Route 9 A Clermont to Pinetown and return From Clermont Taxi Rank turn right into Clermont Road join Posselt Road join Shepstone Road, turn right into Crompton Street, turn right into Union Lane, turn left into Glenugie Road join Moodie Street, turn right into Hill Street into Hill Street Taxi Rank ans return with Hill Street turn left into Moodie Street join Glenugie Road, turn right into Lauth Street, turn left into Crompton Street, turn left into Road join Posselt Road join Clermont Road 			use same route to Clermont Taxi Rank. osselt Road join Shepstone Road,turn right into gie Road join Moodie Street,turn right into Hill left into Moodie Street join Glenugie Road,turn right
12.4	 turn right into North Road to Clermont Taxi Rank Route 10 A (i)Clermont to Westmead and return From Clermont Taxi Rank turn into Clermont Road join Posselt Road join Shepstone Road,turn right into Crompton Street, turn right into Laught Street, turn left into Glenugie Road, turn left into Old Main Road, join Richmond Road, turn right into Trafford Road join Goodwood Road, turn left into Mahogany Road a to a designated Taxi Stop and return along the same route to Clermont Taxi Rank. (ii) Clermont to Westmead/Metrofile and Return From Clermont Taxi Rank turn right into Clermont Road join Posselt Road join Shepstone Road, turn right into Crompton Street, turn right into Clermont Road join Posselt Road join Shepstone Road, turn right into Crompton Street, turn right into Trafford Road join Hillclimb Road to Monza to a designated Taxi Stop and return to Trafford Road join Hillclimb Road to Monza to a designated Taxi Stop and return to Trafford Road join Hillclimb Road to Monza to a designated Taxi Stop and return to Clermont Taxi Rank along the same route. (iii) Clermont to Westmead/bakery and return From Clermont Taxi Rank turn right into Clermont Road join Posselt Road Shepstone Road, turn right into Clermont Taxi Rank along the same route. (iii) Clermont to Westmead/bakery and return From Clermont Taxi Rank turn right into Clermont Road join Posselt Road Shepstone Road, turn right into Crompton Street, turn right into Lauth Street, turn left into Glenugie Road turn right into Old Main Road join Richmond Road, turn right into Lauth Street, turn left into Glenugie Road turn right into Circuit Road, turn right into Clermont Road join Posselt Road Shepstone Road, turn right into Clark Road, turn right into Alexander Road, turn left to Malcolm Road, turn right into Clermont Taxi Rank. 			



Department: Transport **Province of KwaZulu-Natal** GAZETTE LGKZNG74-2018-JAN REGION: ALL

12.5 Route 0 CONDITIONS GENERAL CONDITIONS APPLICABLE TO ALL ROUTES: 1).PASSENGERS MAY BE PICKED UP AND/OR SET DOWN ONLY AT DESIGNATED TAXI RANKS OR TAXI STOPS, WHICH SHALL EXCLUDE BUS STOPS 2)ON THE INBOUND TRIP TO DURBAN, NO PASSENGERS MAY BE PICKED UPEN ROUTE FROM ENTERING THE N3 UNTIL REACHING UNIVERSITY AVENUE TAXI RANK NO 231 3)ON THE TRIP TO MOLWENI WYEBANK, NO PASSENGERS MAY BE SET DOWN UNTIL REACHING M13. 4) ENTRY OR RANKING ON PRIVATE PROPERTY IS NOT PERMITTED WITHOUT THE WRITTEN PERMISSION OF THE LANDLORD, A COPY OF WHICH MUST BE SUPPLIED TO THE BOARD. 5)WITHOUT HAVING ENTERED INTO AN AGREEMENT WITH OTHER OPERATORS ON A COMMON ROUTE, AS CONTEMPLATED BY SECTION 88(2) OF ACT 2000, THE PICKING UP OR SETTING OF PASSENGERS ON SUCH AGREEMENT MUST BE SUPPLIED TO THE BOARD. 6)AT RANKS, WHETHER ON-STREET OR OFF-STREET, ONLY THE TAXIS THAT CAN BE ACCOMADATED IN THE DEMARCATED AREA MAY OCCUPY THE RANK. EXCESS VEHICLES MUST HOLD ELSEWHERE. 7)RANK PERMITS OR LETTERS OF AUTHORITY MUST BE PRODUCED IN RESPECT OF ALL RANKS IN MUNICIPAL AREAS, IN PARTICULAR MAJOR TOWNS AND CITIES AND IN PARTICULAR INTER-PROVINCIAL DESTINATIONS. 8)THE ALLOCATION OF ANY ROUTE OR PORTION OF ROUTE IS SUBJECT TO THE CONDITION THAT IT HAS BEEN APPROVED AND ALLOCATED IN GOOD FAITH AND THAT SUCH ROUTE WILL BE INVALID SHOULD IT TRANSPIRE THAT THE ROUTE OR PORTION THERE OF WILL, OR HAS CAUSED CONFLICT DUE TO IT HAVING BEEN APPROVED BASED ON INCORRECT OR FALSE INFORMATION SUPPLIED TO THE BOARD OR AS RESULT OF AN ERROR.IN SUCH INSTANCE THE OPERATING LICENCE MUST BE RETURNED TO THE BOARD FOR CORRECTION. 9)THE VEHICLE MUST BE COVERED BY MOTOR VEHICLE INSURANCE AS WELL AS PERSONAL LIABILITY INSURANCE. 12.6 **ROUTE 1A** KWA-DABEKA A TO PINETOWN AND RETURN From Kwa- Dabeka A Taxi Rank, passing KK Hostel turn left into North Road, turn left into 3rd Avenue, joining Dinkelman Road, turn right into Shepstone road, turn right into Crompton Street, turn right into Union Lane, Turn left into Glenugie Road joining Moodie Street, turn left into Hill Street, into Hill Street Taxi Rank and return with Hill Street, turn left into Moodie Street join Glenugie Road turn right into Lauth Street, turn left into Crompton Street, turn left into Shepstone Road turn right into Dinkelman road turn left into North Road, and proceed to Kwa-Dabeka "A" Taxi Rank 12.7 ROUTE 3 A KWA-DABEKA D TO PINETOWN From Kwa Dabeka, D Taxi Rank, passing Kwa- Dabeka Clinic turn right into North Road, turn right into 3rd avenue join Dinkelman Road, turn right into Shepstone Road, turn right into Crompton Street, turn right into Union Lane, turn left into Glenugie Road join Moodie Street, turn right into Hill Street, into Hill Taxi Rank and return with Hill Street, turn left into Moodie Street join Glenugie road, turn right into Lauth Street, turn left into Crompton Street, turn left into Shepstone Road, Turn right into Dinkelman road, turn left into 1st avenue, left into North Road and proceed to Kwa Dabeka "D" Taxi Rank. 12.8 **ROUTE 4 A** KWA-DABEKA D TO DURBAN AND RETURN From Kwa Dabeka D Taxi Rang, passing Kwa-Dabeka clinic turn right into North Road, turn right into 3rd Avenue, join Dinkleman Road, join Otto Volek Road, join Stapleton Road, turn left to M13, join N3, Western Free Way, turn right into Grey Street, turn left into West Street, turn left into Aliwal Street, turn left into Pine Street, turn right into Russel Street, turn left into Leopold Street, turn right into City Market, University Avenue, turn right into Rank No. 231 Warwick Avenue and return with Warwick Avenue, turn left into Cannongate Road along N3 Off Ramp and using the same route in the opposite direction and proceed to Kwa Dabeka "D" Taxi Rank. 12.9 **ROUTE 5A** KK HOSTEL TO DURBAN AND RETURN From KK Taxi Rank turn left into North Road, turn right into 12th Street join Dinkelman road join Otto Volek road, join Stapleton Road, turn right into M13 join N3, turn right into Western Freeway, turn right into Grey Street, turn left into West Street, turn left into Ailwal Street, turn left into Pine Street, turn right into Russel Street, turn left into Leopold Street, to City Market, University Avenue, turn right into Rank No. 2317 Warwick Avenue and return with Warwick Avenue turning left into Cannongate Road along N3 Off Ramp and using the same route proceeding to KK Hostel Taxi Rank



Transport Province of KwaZulu-Natal GAZETTE LGKZNG74-2018-JAN **REGION: ALL**

12.10	ROUTE6 A KK HOSTEL TO PINETOWN From KK Rank turn left into North Road, turn right into 12th Street, join Dinkelman road, turn right into Shepstone Road, turn right into Crompton Street, turn right into Union Lane, turn left into Glenugie road, join Moodie Street, turn left into Hill Street into Hill Street Taxi Rank and return with Hill Street, turn left into Moodie Street, join Glenugie road, turn right into Lauth Street, turn left into Crompton Street, turn left into Shepstone Road, turn right into Dinkelman road, turn right into 1st Avenue, turn left into North Road, turn right into and into KK Taxi Rank.
12.11	 ROUTE 7 A (i) KK HOSTEL TO WESTMEAD/ MOTALA FARM AND RETURN From KK Taxi Rank turn left into North Road, turn right into 12th Street, join Dinkelman Road, turn right into Shepstone Road, turn left into Crompton Street, turn right into Lauth Street, turn left into Glenugie Road, turn right into Old Main Road, Richmond Road, turn right into Trafford Street, join Goodwood Road, turn left into Mahogany road to a designated taxi stop and return along the same route to KK Taxi Rank. (ii) KK TO WESTMEAD/ METROFILE AND RETURN From KK Taxi Rank turn left into North Road, turn right into 12th Street join Dinkelman Road, turn right into Shepstone Road, turn right into Crompton Street, turn right into Laught Street, turn left into Glenugie Road, turn right into Old Main Road, Richmond Road, turn right into Trafford Street join Hillclimb Road, to Monza Road to a designated taxi stop, and return along the same route to KK Taxi Rank. (iii) KK TO WESTMEAD/BAKERY AND RETURN From KK Taxi Rank turn left into North Road, turn right into 3rd Avenue join Dinkelman Road, turn right into Shepstone Road, turn right into Crompton Street, turn right into Laught Road, turn left into Glenugie Road, turn left into North Road, turn right into 3rd Avenue join Dinkelman Road, turn right into Old Main Road, Richmond Road, turn right into Laught Road, turn left into Glenugie Road, turn left into North Road, turn right into Crompton Street, turn right into Laught Road, turn left into Glenugie Road, turn right into Old Main Road, Richmond Road, turn right into Alexander Road, turn left into Malcom Road, turn right into Old Main Road, Richmond Road, turn right into Alexander Road, turn left into Malcom Road, turn right into Circuit Road, turn right into Clark Road, turn left unto Alexander Road to a designated taxi stop, and return along the same route to KK Taxi Rank.

			transport Department: Transport Province of KwaZulu-Natal			GAZETTE LGKZNG74-2018-JAN REGION: ALL
1)	Арр	olication N	lumber: APP0096087	2)	Gazette Number: LG	KZNG74-2018-JAN
3)	ID N	10 . 64060	MABASO 25695084 ESTCOURT DISTRICT TAXI ASSOCIATION	4)	Applicant Address: PO BOX 1663 ESTCOURT KWAZULU-NATAL	
5)			nce Holder: NOT APPLICABLE PPLICABLE	6)	3310 Existing Licence Hol NOT APPLICABLE	der Address:
7)	Тур	e of appli	cation: NEW OPERATING LICENCE	8)	Operating Licence N	umber: LKNKZN0110778
9) 11)		nicle Type: gion: UTH	: MINIBUS	10)	1 X 13 (SEATED) + 0	(STANDING)
12.1		ROUTE 29				
12.1			VENI TO ESCOURT			
	From approved Taxi Rank in Mvundlweni KwaNdaba, Mhlungwini School, A 1416, loading and offloading into eMtshezi High School, into P29, Ntabamhlophe Road, offloading only pass Shayamoya, Newlands, Locksloy, Wembezi into a Martin Road, Hellet Road, Richmond Road, Connor Street and turn left into Alexandra Street in the Taxi Rank, offloading and loading and return along the forward route in reverse.			/a, Newlands, Locksloy,		
	:	29.1 ALTE	RNATIVE ROUTE			
			into Harry Miller Road, Subway Road, Albert S loading and return.	Street a	along Alexandra Street,	into the Taxi Rank,
		SETTING	DOWN AND PICKING UP PASSENGERS:			
	 1.Bacon Factory Road R103 into Connor Street into Alexandra Street into Taxi Rank. 2.Narrowtex into Loskop Road; 3.Masonite into Broomcliffe Road; 4.Masonite into Bank Road; and 5.Mosaic into Bank Road 					
12.2		ROUTE 32 WEMBEZI	2. TO ESCOURT			
		From approved Taxi Rank in Wembezi to approved Taxi Rank in Escourt and Wembezi Rank, into Longhomes, Mahhashini, Khwezi, V. Q. Depo, Five Room, Nkwezela, turn left to Locksloy, Newlands, loading and offloading and turn into C Section loading and offloading turn right into P29 Ntabamhlophe Road into Martin Road, Hellet Road, Connor Street and turn left into Alexandra Street into Taxi Rank, offloading and loading and return along the forward route in reverse.				ls, loading and offloading into Martin Road, Hellet
	:	32.1ALTEF	RNATIVE ROUTE			
			Ntabamhlophe Road, into Harry Miller Road, S ndra Street into Taxi Rank. Offloading, loading			
		SETTING	DOWN AND PICKING UP PASSENGERS:			
		Street into 2.Narrowte 3.Masonite 4.Masonite	actory Road R103 into Connor Street into Alex o Taxi Rank. ex into Loskop Road; e into Broomcliffe Road; e into Bank Road; and nto Bank Road	andra		
L						

	transport Department: Transport Province of KwaZulu-Natal	GAZETTE LGKZNG74-2018-JAN REGION: ALL
12.3	CONDITIONS -	
	CONDITIONS/RESTRICTIONS	
	 Passengers may be picked up and / or set down only designated Taxi Ranks or Taxi Stops, which shall exclude Bus Stops. 	
	2. On the inbound trip to Durban, Pietermaritzburg, Empangeni, Vereeniging, Vryheid, Ladysmith, Qwaqwa, Newcastle, and Johannesburg no passengers may be picked up enroute from leaving the magisterial of Escourt until reaching the destination rank.	
	 On the return trip to Dundee, no passengers may be set down until reaching the Magisterial District of Escourt. 	
	4. Entry or ranking on private property is not permitted without the written permission of the landlord, a copy of which must be supplied to the Board before uplifting the operating licence	
	5. Without having entered into an agreement with the other operators on a common route, as contemplated by Section 88	
	(2) (b) of Act 22 of 2000, picking up or setting down of passengers on such route is not permitted. A copy of such agreement must be supplied to the Board.	
	6. At ranks, whether on-street or off-street, only the taxis that can be accommodated in the demarcated area may occupy the rank, excess vehicles must hold elsewhere at designated holding arrears.	
	 Rank permits or letters of authority must be produced when uplifting, in respect of all ranks in Municipal arrears, in particular major towns and cities and in particular in respect of inter-provincial destinations. 	
	8. The vehicle must be covered by motor vehicle insurance as well as personal liability insurance.	
	9. The allocation of any route or portion of he route is subject to the condition that has been approved and allocated in good faith and such route will be invalid should it transpire that the route or portion thereof will, or has caused conflict due to it having been approved based on incorrect or false information supplied to the Board, or as a result of an error. In such instance the operating licence must bereturned to the Board for correction.	

		transport Department: Transport Province of KwaZulu-Natal		L	GAZETTE _GKZNG74-2018-JAN REGION: ALL
1)	Application	Number: APP0096088	2)	Gazette Number: LGK	ZNG74-2018-JAN
3)			4)	Applicant Address: 57 SILVERGULL DRIVI LOTUS PARK, ISIPING KWAZULU-NATAL KWA-ZULU NATAL 4133	
5)	Existing Lice ID NO. NOT	ence Holder: NOT APPLICABLE APPLICABLE	6)	Existing Licence Hold NOT APPLICABLE	er Address:
7)	Type of appl	ication: NEW OPERATING LICENCE	8)	Operating Licence Nu	mber: LKNKZN019118
9)	Vehicle Type	: MINIBUS	10)	1 X 15 (SEATED) + 0 (\$	STANDING)
11)	Region: NIN	GIZMU 1			
12.1	ISIPINGO	ED ROUTES SUBURBS AND CLAIRWOOD TRANSPORT	ASSC	OCIATION	
	ISIPINGO CBD – SUBURBS OF ISIPINGO : ROUTE 1 ORIENT HILL				
	FROM RANK IN ISIPINGO CBD PROCEEDING RIGHT INTO ALEXANDRA AVENUE, RIGHT INTO THOMAS AVENUE, RIGHT INTO CHURCH LANE, RIGHT INTO OLD MAIN ROAD, LEFT INTO ORIENT DRIVE, TURNING RIGHT INTO TANGERINE GROVE, LEFT ONTO STRAWBERRY ABVENUE, LEFT INTO ORIENT DRIVE, RIGHT INTO CITRUS DRIVE, RIGHT INTO OLD MAIN ROAD RETURN TO RANK AS PER FORWARE ROUTE IN REVERSE.				ORIENT DRIVE, E, LEFT INTO ORIENT
12.2	ROUTE 2	LOTUS PARK:			
	AVENUE, INTO CO	NK IN ISIPINGO CBD PROCEEDING RIGHT RIGHT INTO CHURCH LANE, RIGHT ONTO COS AVENUE TURNING LEFT INTO LOTUS ID RETURN BACK AS PER FORWARD ROU	OLD I DRIVE	MAIN ROAD, RIGHT INT PROCEEDING SOUTH	O LOTUS DRIVE, LEFT
12.3	ROUTE 3	POSTUM ROAD MALAGAZI			
	AVENUE, RANK AT	NK IN ISIPINGO CBD PROCEEDING RIGHT RIGHT INTO CHURCH LANE, RIGHT INTO (THE INTERSECTION WITH POSTUM ROAD ID PROCEED TO ISIPINGO CBD TAXI RANK	OLD M	AIN ROAD, RIGHT INTC	LOTUS DRIVE, TO THE
12.4	ROUTE 4	ISIPINGO TO DURBAN VIA ORIENT HILL			
	AVENUE, INTO ORI INTO ORI PROSPEC ROAD, RI INTO COI ROAD, LE	NK IN ISIPINGO CBD PROCEEDING RIGHT RIGHT INTO CHURCH LANE, RIGHT INTO (ENT DRIVE, RIGHT INTO TANGERINE GRO ENT DRIVE, RIGHT INTO OLD MAIN ROAD, CTON ROAD PROCEED INTO M4 NORTH AN GHT INTO WARWICK AVENUE, RIGHT INTO MMERCIAL ROAD, LEFT INTO ALIWAL STREET INTO MARKET ROAD AND PROCEED TO ROAD INTO THE M4 AND PROCEED ALONG E.	OLD M VE, LE INTO ND PR O WES EET, L O RAN	AIN ROAD, LEFT INTO (FT INTO STRAWBERR JEFFELS ROAD, INTO V OCEED TO DURBAN DI T STREET, LEFT INTO I EFT INTO ORDINANCE IK 49AND RETURN TO I	CITRUS DRIVE, LEFT Y DRIVE ROAD, LEFT WILCOX ROAD ACROSS RECT, LEFT INTO FIELD STREET, RIGHT ROAD, INTO LEOPOLD SIPINGO ALONG

		transport Department: Transport Province of KwaZulu-Nata		GAZETTE LGKZNG74-2018-JAN REGION: ALL
12.5	FROM TA TURNING ROAD AC MOORE F ROAD, IN THEREAF ONTO RA PICKING AVENUE	RIGHT ON LOTUS DRIVE, ROSS PROSPECTON NOR ROAD OFFRAMP, COMMER TO LEOPOLD STREET PRO TER PROCEED TO RANK A NK AT CORNER OF FIELD/ /DROPPING PASSENGERS ACROSS ONTO LEOPOLD S	PROCEED AS PER ROUTE 3, TURNING TURNING LEFT INTO OLD MAIN ROAD, I TH ON R102 SOUTH COAST ROAD ONTO CIAL ROAD, LEFT INTO ALIWAL STREET CEEDING SOUTH TO RANK 49 NEAR D T CATHEDRAL ROAD AND PROCEED T PINE STREET, PROCEED RIGHT ON CO AT RANK NEAR WORKSHOP PROCEED STREET PICKING / DROPPING PASSEN R PROCEED SOUTH ONTO M4, AND RE	INTO JEFFELS, INTO WILCOX O M4 NORTH, LEFT INTO T, LEFT INTO ORDINANCE URBAN MARKET, TO WEST STREET, LEFT DMMERCIAL ROAD AND DING LEFT ONTO NMR GERS AT RANK 49 NEAR
	1. PASSE STOP, WI 2. ON THE ENTERIN 3. ON THE 4. ENTRY OF THE L 5. WITHO ROUTE, A DOWN OF BE SUPP 6. AT RAN ACCOMO ELSEWHE	HICH SHALL EXCLUDE BUS E IN BOUND TRIP TO DURB G THE M4, UNTIL REACHIN E RETURN TRIP TO ISIPING OR RANKING ON PRIVATE ANDLORD, A COPY OF WH UT HAVING ENTERED INTO AS CONTEMPLATED BY SEC F PASSENGERS ON SUCH LIED TO THE BOARD. NKS, WHETHER ON – STREI DATED IN THE DEMARCAT ERE AT DESIGNATED HOLD	AN, NO PASSENGERS MAY BE PICKED G THE DURBAN TAXI RANK NO 49. O, NO PASSENGERS MAY BE SET DOW PROPERTY IS NOT PERMITTED WITHO ICH MUST BE SUPPLIED TO THE BOAR O AN AGREEMENT WITH OTHER OPERA CTION 88(2)(B) OF ACT 22 OF 2000, THE ROUTE IS NOT PERMITTED. A COPY OF ET OR OFF – STREET, ONLY THE TAXIS ED AREA MAY OCCUPY THE RANK, EXO DING AREAS.	UP EN ROUTE FROM VN UNTIL LEAVING THE M4. DUT WRITTEN PERMISSION D. ATORS ON A COMMON E PICKING UP OR SETTING F SUCH AGREEMENT MUST S THAT CAN BE CESS VEHICLES MUST HOLD
	MUNICIP/ PROVINC 8. THE AL HAS BEEI SHOULD DUE TO I THE BOA	AL AREAS, IN PARTICULAR HAL DESTINATIONS. LOCATION OF ANY ROUTE N APPROVED AND ALLOCA IT TRANSPIRE THAT THE R T HAVING BEEN APPROVEI RD OR AS A OF AN ERROR. IN SUCH INS	AUTHORITY MUST BE PRODUCED IN RE MAJOR TOWNS AND CITIES AND IN PA OR PORTION OF A ROUTE IS SUBJEC TED IN GOOD FAITH AND THAT SUCH I OUTE OR PORTION THEREOF WILL, OF D BASED ON INCORRECT OR FALSE IN STANCE THE OPERATING LICENCE MU	RTICULAR INTER- T TO THE CONDITION THAT IT ROUTE WILL BE INVALID R HAS CAUSED CONFLICT FORMATION SUPPLIED TO

	transport Department: Transport Province of KwaZulu-Natal		GAZETTE LGKZNG74-2018-JAN REGION: ALL
1)	Application Number: APP0096094	2)	Gazette Number: LGKZNG74-2018-JAN
3)	Applicant: R PILLAY ID NO. 6212095145087 Association: ISIPINGO SUBURBS AND CLAIRWOOD TRANSPORT ASSOCIATION	4)	Applicant Address: 37 PARDY ROAD ISIPINGO HILLS 4133
5)	Existing Licence Holder: NOT APPLICABLE ID NO. NOT APPLICABLE	6)	Existing Licence Holder Address: NOT APPLICABLE
7)	Type of application: NEW OPERATING LICENCE	8)	Operating Licence Number: LGKZN1103000273
9)	Vehicle Type: MINIBUS	10)	1 X 15 (SEATED) + 0 (STANDING)
11)			
12.1	FROM TAXI RANK IN ISIPINGO CBD PROCEED AS TURNING LEFT INTO OLD MAIN ROAD, INTO JEFI NORTH ON R102 SOUTH COAST ROAD ONTO M4 COMMERCIAL ROAD, LEFT INTO ALIWAL STREET STREET PROCEEDING SOUTH TO RANK 49 NEAF AT CATHEDRAL ROAD AND PROCEED TO WEST PINE STREET, PROCEED RIGHT ON COMMERCIA RANK NEAR WORKSHOP PROCEEDING LEFT ON PICKING / DROPPING PASSENGERS AT RANK 49 SOUTH ONTO M4, AND RETURN TO ISIPINGO AS	FELS, INT NORTH, T, LEFT IN R DURBA STREET, AL ROAD ITO NMR	TO WILCOX ROAD ACROSS PROSPECTON LEFT INTO MOORE ROAD OFFRAMP, NTO ORDINANCE ROAD, INTO LEOPOLD N MARKET, THEREAFTER PROCEED TO RANK LEFT ONTO RANK AT CORNER OF FIELD/ AND PICKING /DROPPING PASSENGERS AT AVENUE ACROSS ONTO LEOPOLD STREET URBAN MARKET AND THEREAFTER PROCEED
12.2	PROM RANK IN ISIPINGO CBD PROCEEDING RIG AVENUE, RIGHT INTO CHURCH LANE, RIGHT INT TURNING RIGHT INTO TANGERINE GROVE, LEFT DRIVE, RIGHT INTO CITRUS DRIVE, RIGHT INTO ROUTE IN REVERSE.	O OLD M	IAIN ROAD, LEFT INTO ORIENT DRIVE, TRAWBERRY AVENUE, LEFT INTO ORIENT
12.3	FROM RANK IN ISIPINGO CBD PROCEEDING RIG AVENUE, RIGHT INTO CHURCH LANE, RIGHT ON INTO COCOS AVENUE TURNING LEFT INTO LOTU ROAD AND RETURN BACK AS PER FORWARD RO	TO OLD I JS DRIVE	MAIN ROAD, RIGHT INTO LOTUS DRIVE, LEFT PROCEEDING SOUTH, LEFT ONTO OLD MAIN
12.4	POSTUM ROAD MALAGAZI FROM RANK IN ISIPINGO CBD PROCEEDING RIG AVENUE, RIGHT INTO CHURCH LANE, RIGHT INT RANK AT THE INTERSECTION WITH POSTUM RO AND PROCEED TO ISIPINGO CBD TAXI RANK.	O OLD M	IAIN ROAD, RIGHT INTO LOTUS DRIVE, TO THE
12.5	FROM RANK IN ISIPINGO CBD PROCEEDING RIG AVENUE, RIGHT INTO CHURCH LANE, RIGHT INT INTO ORIENT DRIVE, RIGHT INTO TANGERINE GI INTO ORIENT DRIVE, RIGHT INTO OLD MAIN ROA PROSPECTON ROAD PROCEED INTO M4 NORTH ROAD, RIGHT INTO WARWICK AVENUE, RIGHT IN INTO COMMERCIAL ROAD, LEFT INTO ALIWAL ST ROAD, LEFT INTO MARKET ROAD AND PROCEED MARKET ROAD INTO THE M4 AND PROCEED ALC REVERSE.	TO OLD M ROVE, LE AD, INTO I AND PR NTO WES TREET, L D TO RAN	IAIN ROAD, LEFT INTO CITRUS DRIVE, LEFT EFT INTO STRAWBERRY DRIVE ROAD, LEFT JEFFELS ROAD, INTO WILCOX ROAD ACROSS OCEED TO DURBAN DIRECT, LEFT INTO T STREET, LEFT INTO FIELD STREET, RIGHT EFT INTO ORDINANCE ROAD, INTO LEOPOLD IK 49 AND RETURN TO ISIPINGO ALONG

			transport		GAZETTE
2			Department:		LGKZNG74-2018-JAN
4	CALIFORNIA CONTRACTOR		Transport Province of KwaZulu-Natal		REGION: ALL
1)	Ар	plication N	lumber: APP0096099	2)	Gazette Number: LGKZNG74-2018-JAN
3)	Ap ID	plicant: M NO. 56050	T ZULU	4)	Applicant Address: P O BOX 1548 VRYHEID KWZULU NATAL 3100
5) Existing Licence Holder: NOT APPLICABLE 6) Existing Licence			Existing Licence Holder Address: NOT APPLICABLE		
7)	Туј	pe of appli	cation: NEW OPERATING LICENCE	8)	Operating Licence Number: LGKZN0803000546
9)			: MINIBUS	10)	1 X 15 (SEATED) + 0 (STANDING)
	_	gion: ZUL			
12.1			SERVICE: FROM VRYHEID TAXI RANK TO ID RETURN.	POIN	ITS WITHIN THE PROVINCE OF KWAZULU-
12.2		AND TURI AGAIN IN ⁻ PASSING TURN LEF STREET,T	N RIGHT INTO N11 INTO LAINGSNEK STRE TO PIENAAR STREET, IN VOLKRUST, THEN GREYLINGSTAD THEN RIGHT TO R51 PAS TT TO M2 WEST,TURN INTO RISSIK STREE TAXI RANK IN JOHANNESBURG, AND RETU	ET, LE I CON SING T, INT IRN U	BALFOUR TO JOIN N3 PASSING HEIDELBERG O DE VILLIERS, INTO WANDERERS SING THE SAME ROUTE
12.3		WITH SAN JOIN N11		GLEN	T AND JOIN R34 WITH BECOME R33 CONTINUE COE, CONTINUE WITH THE SAME ROAD AND REACHING LADYSMITH TAXI RANK, AND
12.4		P34/4 COI WITH N2 I JOIN N17, JOIN N3 F	NTINUE WITH PAULPIETERSBURG PROCE NTO PIET RETIEF CONTINUE WITH N2 INT CONTINUE AND PASS LEANDRA, PROCEE ROCEED WITH N3 JOIN M2 WEST TURN IN ERS STREET TAXI RANK IN JOHANNESBUI	ED WI O ERN D WIT	
12.5		WITH THE	SAME ROAD, TURN RIGHT INTO R618, PA	SS NO	CENT ROAD, TURN LEFT INTO R66, CONTINUE GOME POLICE STATION THEN TURN RIGHT ANK AND RETURN USING THE SAME ROUTE
12.6		LEFT INTO		RN RI	34 CONTINUE WITH THE SAME ROAD TURN IGHT INTO MAHLABATHINI THEN PROCEED TO DUTE
12.7		STREET I		ROAD D EMP	ETCH CRESCENT, TURN LEFT INTO EAST D, PASS MELMOTH TURN LEFT TO NKWALINI, PANGENI TAXI RANK AND RETURN.
12.8		PASS MEI PASS BAL RIGHT IN OLD FOR AND RETI	LMOTH JOINING R66, PASS ESHOWE, PAS LLITO THEN CONTINUE ALONG THE COAS TO LEOPARD STREET THEN JOIN BEREA F T ROAD THEN TURN LEFT INTO UMGENI R	s gin T the Road, Oad <i>i</i>	EET INTO R34 AND CONTINUE ALONG R34, IGINDLOVU TILL JOIN N2 PROCEED ALONG N2, IN TURN LEFT INTO UMGENI ROAD AND TURN , CONTINUE INTO NEW MARKET TURN INTO AGAIN INTO NEW DURBAN STATION TAXI RANK
12.9		FROM VR	YHEID PLAZA TO PONGOLA.		
		R69, PAS	YHEID PLAZA TAXI RANK INTO STRETCH (S LOUWSBURG, CONTINUE ALONG R69 TH G PONGOLA TAXI RANK, AND RETURN.		CENT, TURN LEFT INTO R69, CONTINUE ALONG URN LEFT INTO N2 AND PROCEED UNTIL
		RETURN	JOURNEY: SAME AS FORWARD.		

		transport Department: Transport Province of KwaZulu-Natal	GAZETTE LGKZNG74-2018-JAN REGION: ALL
12.10	VRYHEID	PLAZA TO PAULPIETTERSBURG.	
		YHEID PLAZA TAXI RANK INTO STRETCH CRESCENT ROAD, TURN LE /4, CONTINUE WITH THE SAME ROAD AND TURN RIGHT INTO PAULPI	
	RETURN		
	R33, CON RETURN.	YHEID PLAZA TAXI RANK, INTO CHURCH STREET, TURN RIGHT INTO TINUE WITH THE SAME ROAD AND TURN RIGHT INTO PAULPIETTER: JOURNEY: SAME AS FORWARD JOURNEY.	EMMET STREET, JOIN SBURG TAXI RANK AND
12.11	VRYHEID	PLAZA TAXI RANK TO DUNDEE.	
		YHEID PLAZA TAXI RANK, TURN RIGHT INTO CHURCH STREET, CON JOIN R34 BECOMING R33, INTO AND ALONG R33, TURN RIGHT INTO I	
	RETURN	JOURNEY: SAME AS FORWARD JOURNEY.	
12.12	VRYHEID	PLAZA TAXI RANK TO NQUTHU.	
	AND TUR	YHEID TAXI RANK INTO CHURCH STREET AND JOIN R34,CONTINUE N N LEFT AT BLOOD RIVER INTO P54,CONTINUE WITH THE SAME ROAD TAXI RANK.	
	RETURN	JOURNEY: SAME AS FORWARD JOURNEY.	
	JOIN R34 ROAD IN1	YHEID PLAZA TAXI RANK INTO CHURCH STREET THEN TURN LEFT IN CONTINUE WITH THE SAME ROAD AND TURN RIGHT INTO P463 CON TO EMONDLO AND CONTINUE PASS MONDLO AND TURN LEFT INTO F AD AND TURN LEFT INTO NQUTHU TAXI RANK.	TINUE WITH THE SAME
	RETURN	JOURNEY SAME AS FORWARD JOURNEY.	
12.13	VRYHEID	PLAZA RANK TO NKANDLA.	
	ROAD AN CONTINU	YHEID PLAZA TAXI RANK INTO CHURCH STREET,AND JOIN R34,CON D TURN LEFT INTO P54 AT BLOODRIVER,CONTINUE WITH THE SAME E WITH THE SAME ROAD AND TURN RIGHT INTO FORT LUWIS,CONT TIL NKANDLA TAXI RANK.	ROAD PASS NQUTHU
	-	JOURNEY: SAME AS FORWARD JOURNEY.	
12.14	FROM VR UTRCHT, NEWCAS	PLAZA TAXI RANK TO NEWCASTLE. YHEID TAXI RANK INTO CHURCH STREET,INTO R33 TURN RIGHT AT THEN TURN LEFT INTO R23 THEN TURN RIGHT AND JOINING ALLEN TLE TAXI RANK AND RETURN.	
	IRETURN	JOURNEY: SAME AS FORWARD JOURNEY.	

			transport Department: Transport Province of KwaZulu-Natal		GAZETTE LGKZNG74-2018-JAN REGION: ALL
1)	Ар	plication N	Number: APP0096101	2)	Gazette Number: LGKZNG74-2018-JAN
3)	ID	NO. 72042	T NTOMBELA 205605083 KLIPRIVER TAXI ASSOCIATION	4)	Applicant Address: 553 JABAVU LOCATION STEADVILLE LADYSMITH 3373
5)			ence Holder: NOT APPLICABLE APPLICABLE	6)	Existing Licence Holder Address: NOT APPLICABLE
7)	Ту	pe of appli	ication: NEW OPERATING LICENCE	8)	Operating Licence Number: LGKZN0303000670
9)	Ve	hicle Type	: MINIBUS	10)	1 X 15 (SEATED) + 0 (STANDING)
11)	Re	gion: UTH	UKELA		
12.1			IPRIVER TAXI RANK TO POINTS WITHIN TH UP OR SETTING DOWN OF PASSENGERS		
12.2	 STEADVILLE TO LADYSMITH / LYELL STREET TAXI RANK INBOUND. FROM STEADVILLE TAXI RANK AT MADIBA STREET, JOIN CEMETRY ROAD, TURN LEFT TO ILIING ROAD, OFF AND LOAD PASSENGERS, TURN RIGHT TO ALFRED STREET, TURN LEFT TO CRAWSHAW ROAD, JOIN LYELL STREET, TURN LEFT TO LYELL STREET TAXI RANK. OUTBOUND. FROM LYELL STREET TAXI RANK, TURN LEFT TO QUEEN STREET, TURN RIGHT TO LYELL STREET, JOIN CRAWSHAW ROAD, TURN RIGHT TO ALFRED STREET, TURN LEFT TO LYELL STREET, JOIN CRAWSHAW ROAD, TURN RIGHT TO ALFRED STREET, TURN LEFT TO ILLING ROAD, OFF LOAD AND LOAD PASSENGERS, TURN RIGHT TO CEMETERY ROAD, JOIN MADIBA ROAD AT STEADVILLE TAXI RANK. 				
12.3					N LEFT TO TSAKANE ROAD, TURN RIGHT TO . AREA, RETURN USING THE SAME ROUTE

 STREET, ALONG LYELL STREET, TURN LEFT INTO N11, ALONG N11, TURN RIGHT INTO R616, PRI ALONG R616, TURN LEFT INTO R74, TURN LEFT INTO KINGSWAY STREET, TURN RIGHT INTO APPROVED TAXI RANK IN BERGVILLE, INTO HIGH STREET TURN RIGHT INTO SMOTH STREET, TURN RIGHT INTO SMOTH STREET, TURN RIGHT INTO SMOTH STREET, TURN RIGHT INTO R74, TURN RIGHT INTO R616, PROCEED ALONG R616, TURN LEFT INTO NING STREET, TURN RIGHT INTO R74, TURN RIGHT INTO R616, PROCEED ALONG R616, TURN LEFT INTO NING STREET, TURN RIGHT INTO R74, TURN RIGHT INTO R616, PROCEED ALONG R616, TURN LEFT ING NING NTURN LEFT INTO NING STREET, TURN RIGHT INTO R74, TURN RIGHT INTO R616, PROCEED ALONG R616, TURN LEFT ING NING NTURN LEFT INTO NING STREET, TURN RIGHT INTO R74, TURN RIGHT INTO R616, PROCEED ALONG R616, TURN LEFT ING NING NUTRA LEFT INTO NING NTURN LEFT ING COROCEDAL ROAD, STREET TAXI RANK MFUMALANGA - MATATIELE, 22065P22019010052040, KZNBRCDBN0000717 ROUTE 6. MPUMALANGA TAXI RANK TO MATATIELE INBOUND FORWARD ORIGIN: MPUMALANGA RANK, TURN RIGHT TON MATATIELE, TAXI RANK NDAD, TURN LEFT TO GEORGEDALE ROAD, JOIN R103, N3 TO PIETERMARITZBURG, TURN OFF TO R56 UMLAAS ROAD ROUTE: RICHMOND, IXOPO, UMZIMKHULU, KOKSTAD TO OFFLOAD. DESTINATION: MATATIELE TAXI RANK, STATION ROAD, MARKET ROAD, 56 TO UMLAAS ROAD ROUTE: UMLAAS ROAD CAMPERDOWN, CATO RIDGE GEORGEDALE DESTINATION: MPUMALANGA TAXI RANK TO HAMARSDALE AND ELANGENI INDUSTRIES FROM (ORI MPUMALANGA ATAXI RANK TO HAMARSDALE AND ELANGENI INDUSTRIES FROM (ORI MPUMALANGA TAXI RANK NO HEYIWA MAIN ROAD, TURN LEFT ANDERSON ROAD ELANGENI INDUSTRIES AND RETURN BACK ON THE SAME ROUTE TO ALL UNITS WITHIN MPUMALANGA (INCLUDING EMALANGENT TURN RIGHT TURN RELY ROAD, TURN RIGHT PAS, RIGHT ANDERSON ROAD ELANGENI INDUSTRIES AND RETURN BACK ON THE SAME ROUTE TO ALL UNITS WITHIN MPUMALANGA (INCLUDING EMALANGA TAXI RANK TO HAMARSDALE, AND RETURN ROAD, RIGHT ANDERSON ROAD ALEANGENI MOUTS MITHIN MPUMALANGA A PINETOWN, 22065P2206FR00052046, KZNBRCDBN0000721 <l< th=""><th></th><th></th><th>transport Department: Transport Province of KwaZulu-Natal</th><th></th><th></th><th>GAZETTE LGKZNG74-2018-JAN REGION: ALL</th></l<>			transport Department: Transport Province of KwaZulu-Natal			GAZETTE LGKZNG74-2018-JAN REGION: ALL
 ID NO. 530829562086 PÓ BOX 744 Association: KLIPRIVER TAXI ASSOCIATION EZAKHENI Stisting Licence Holder: NOT APPLICABLE Existing Licence Holder: NOT APPLICABLE Existing Licence Holder: NOT APPLICABLE Type of application: NEW OPERATING LICENCE Operating Licence Number: NOTAVALL Vehicle Type: MINIBUS 10) 1 X 12 (SEATED) + 0 (STANDING) Region: UTHUKELA 11. Region: UTHUKELA 12.1 16.LADYSMITH TO BERGVILLE INBOUND: FROM LYELL STREET TAXI RANK, TURN LEFT INTO NTA ALONG R16, TURN LEFT INTO R74, TURN LEFT INTO NTI, ALONG N11, TURN RIGHT INTO R616, PR STREET, TURN LEFT INTO R74, TURN LEFT INTO KINGSWAY STREET, TURN LEFT INTO R616, PR STREET, TURN RIGHT INTO R74, TURN RIGHT INTO SOUTH STREET, TURN LEFT INTO NG STREET, TURN LEFT INTO NTIO SAUANST STREET, TURN LEFT INTO NTIO SOUTH STREET, TURN LEFT INTO NTIO SHAWATT STREET, TURN RIGHT INTO SOUTH STREET, TURN RIGHT INTO SHAWATT STREET, TURN RIGHT INTO SOUTH STREET, TURN RIGHT INTO SHAWATT STREET, TURN RIGHT INTO NEYL STREET, TURN RIGHT INTO R16, PROCEED ALONG R616, TURN LEFT INTO N11, R103, TURN LEFT INTO N11, ALONG NATATILEL STREET TAXI RANK MPUMALANGA - MATATILEL 52065P22019010052040, KZNBRCDBN0000717 ROUTE & MEUMALANGA TAXI RANK TO MATATILEL BIOJUND FORWARD ORIGIN: MPUMALANGA RANK TURN RIGHT INTO R41, TURN RIGHT INTO R41, R103, N3 TO PIETETMARIT2BURG, TURN OFF TO R56 UNLAAS ROAD ROUTE: UMLAAS ROAD, CAMPERDOWN, CATO RIDGE GEORGEDALE ROAD, JOIN R103, N3 TO PIETEMARIT2BURG, TURN COFF TO R56 UNLAAS ROAD ROUTE: UMLAAS ROAD, CAMPERDOWN, CATO RIDGE GEORGEDALE ROAD, JOIN R103, N3 TO PIETEMARTIZBURG, TURN COFF TO R50 UNLAAS ROAD ROUTE: UMLAAS ROAD, CAMPERDOWN, CATO RIDGE GEORGEDALE ROAD, JOIN R103, N3 TO PIETEMARTIZBURG, TURN COFF TO R50 UNLAAS ROAD ROUTE: UMLAAS ROAD, CANPERDOWN, CATO RIDGE GEORGEDA	1)	Application N	Number: APP0096102	2)	Gazette Number: LG	KZNG74-2018-JAN
ID NO. ŇOT APPLICABLE NOT APPLICABLE 7) Type of application: NEW OPERATING LICENCE 8) Operating Licence Number: NOTAVAIL 9) Vehicle Type: MINIBUS 10) 1 X 12 (SEATED) + 0 (STANDING) 111 Region: UTHUKELA 10) 1 X 12 (SEATED) + 0 (STANDING) 12.1 16 LADYSMITH TO BERGVILLE INBOUND: FROM LYELL STREET TAXI RANK, TURN LEFT INTO NEST STREET, ALONG WEST STREET, TURN RIGHT INTO APPROVED TAXI RANK IN BERGVILE, UNTO HIGH STREET TURN RIGHT INTO SHAWATT STREET, TURN RIGHT INTO APPROVED TAXI RANK IN BERGVILE, INTO HIGH STREET TURN RIGHT INTO SHAWATT STREET, TURN RIGHT INTO SHAWATT STREET, TURN RIGHT INTO SHAWAT STREET, TURN RIGHT INTO SHAWATA STREET, TURN RIGHT TAXI RANK MPUMALANGA - MATATIELE, 22065P22019010052040, KZNBRCDBN0000717 ROUTE: RUCHMOND, IXOPO, UMZIMKHUU, KOKSTAD TO OFFLOAD. DESTINATION: WATATIELE TAXI RANK TO MATHELE TAXI RANK OUT ROUTE: RICHMOND, IXOPO, UMZIMKHUU, KOKSTAD TO OFFLOAD. DESTINATION: WATATIELE TAXI RANK TO RABA COMBANGA TAXI RANK AND RABA AND RET ROAD, 50 TO UMLAAN ROAD, CAMPERDOWN, CATO RIGGE COREDALE DUTTE: UNLAAS ROAD, CAMPERDOWN, CATO RIGGE COREDALE DUTTE: UMLAAS ROAD, CAMPERDOWN, CATO RIGGE COREDALE DUTTE: VMUNALANGA TAXI RANK TO HAMMARSDALE AND ELANGENI MPUMALANGA TAXI RANK ON MEYIWA MAIN ROAD, TURN LEFT ANDERSON ROAD	Í I	D NO . 53082	95662086	4)	P.O BOX 744 EZAKHENI	
 10) 1 X 12 (SEATED) + 0 (STANDING) 11) Region: UTHUKELA 12.1 16 LADYSMITH TO BERGVILLE INBOUND: FROM LYELL STREET TAXI RANK, TURN LEFT INTO LYE STREET, ALONG LYELL STREET, TURN LEFT INTO N11, ALONG N11, TURN RIGHT INTO R616, PRI ALONG R616, TURN LEFT INTO R74, TURN LEFT INTO KINGSWAY STREET, TURN RIGHT INTO SO STREET, TURN LEFT INTO R74, TURN LEFT INTO KINGSWAY STREET, TURN RIGHT STREET TURN RIGHT INTO R74, TURN LEFT INTO R04D, MARKIN BERGVILLE, INTO HIGH STREE TURN RIGHT INTO R74, TURN RIGHT INTO R616, PROCEED ALONG R616, TURN LEFT INTO RANK IN BERGVILLE OUTBOUND: FROM APPROVED TAXI RANK IN BERGVILLE, INTO HIGH STREE TURN RIGHT INTO SHAWATT STREET, TURN RIGHT INTO SOLONG R616, TURN LEFT INTO KING STREET, TURN RIGHT INTO R74, TURN RIGHT INTO R616, PROCEED ALONG R616, TURN LEFT INTO KING STREET, TURN RIGHT TO MEYIWA ROAD, TURN RIGHT INTO SOLONG R616, TURN LEFT INTO KING RANK, TURN RIGHT TO MEYIWA ROAD, TURN LEFT TO RECORDED ALONG R616, TURN LEFT ROUTE 6. MPUMALANGA TAXI RANK TO MATATIELE INBOUND FORWARD ORIGIN: MPUMALANGA RANK, TURN RIGHT TO MEYIWA ROAD, TURN LEFT TO GEORGEDALE ROAD, JOIN R103, N3 TO PIETERMARITZBURG, TURN OFF TO R56 UMLAAS ROAD ROUTE: RICHMONDI, IXOPO, UMZIMKHULU, KOKSTAD TO OFFLOAD. DESTINATION: MATATIELE TAXI RANK, STATION ROAD, INTO MATATIELE TAXI RANK OUT RETURN ORIGIN: MATATIELE TAXI RANK, STATION ROAD, MARKET ROAD, 56 TO UMLAAS ROAD ROUTE: JMULAAS ROAD, CAMPERDOWN, CATO RIDGE GEORGEDALE DESTINATION: MATATIELE TAXI RANK OT HAMMARSDALE AND ELANGENI INDUSTRIES FROM (ORI MPUMALANGA - HAMMERSDALE, 22065P2065P0052043, KZNBRCOBNO00720 ROUTE 7.MPUMALANGA TAXI RANK ON MEYIWA MAIN ROAD, TURN LEFT 2011 STREET, TURN RIGHT 7409 STREET, TURN RIGHT 7405 SIGHT TURN KELY ROAD, TURN LEFT ANDERSON ROAD ELANGENI INDUSTRIES AND RETURN BACK ON THE SAME ROUTE TO ALL UNITS WITHIN MPUMALANGA (INCLUDING EMALANGENI) MPUMALANGA TAXI RANK ON MEYIWA MAIN ROAD, TURN LEFT 2011 STREET, TURN RIGHT 7405 STREET, TURN RIGHT 700 STREET, TURN RIGHT 7405 STREET, TURN RIGHT 7455, TURN RIGHT MA				6)		der Address:
 11) Region: UTHUKELA 12.1 16.LADYSMITH TO BERGVILLE INBOUND: FROM LYELL STREET TAXI RANK, TURN LEFT INTO LYE STREET, ALONG LYELL STREET, TURN LEFT INTO N11, ALONG N11, TURN RIGHT INTO R616, PRI ALONG R616, TURN LEFT INTO R74, TURN LEFT INTO KINGSWAY STREET, TURN RIGHT INTO AS STREET, TURN LEFT INTO R74, TURN LEFT INTO KINGSWAY STREET, TURN RIGHT INTO AS RANK IN BERGVILLE, OUTBOUND: FROM APPROVED TAXI RANK IN BERGVILLE, INTO HIGH STREET TURN RIGHT INTO SHAWATT STREET, TURN RIGHT INTO SOUTH STREET, TURN LEFT INTO KING STREET, TURN RIGHT INTO R74, TURN RIGHT INTO SOUTH STREET, TURN LEFT INTO KING STREET, TURN RIGHT INTO R74, TURN RIGHT INTO SOUTH STREET, TURN LEFT INTO KING STREET, TURN RIGHT TO N11, INTO LYELL STREET TURN RIGHT INTO LYELL STREET TAXI RANK MPUMALANGA - MATATIELE, 2005P22019010052040, KZNBRCDBN000717 ROUTE 6. MPUMALANGA TAXI RANK TO MATATIELE INBOUND FORWARD ORIGIN: MPUMALANGA RANK, TURN RIGHT TO MEYIWA ROAD, TURN LEFT TO GEORGEDALE ROAD, JOIN R103, N3 TO PIETERMARITZBURG, TURN OFF TO R56 UMLAAS ROAD ROUTE: RICHMOND, IXOPO, UMZIMKHULU, KOKSTAD TO OFFLOAD. DESTINATION: MATATIELE MAXI RANK, STATION ROAD, MARKET ROAD, 56 TO UMLAAS ROAD ROUTE: RICHMOND, IXOPO, UMZIMKHULU, KOKSTAD TO OFFLOAD. DESTINATION: MPUMALANGA TOWNSHIP AND EMALANGENI MPUMALANGA - HAMMERSDALE, 22065P22065P00052043, KZNBRCDBN000720 ROUTE: TURN RIGHT P385, RIGHT TURN KELY ROAD, TURN LEFT AND ETANGENI INUDARS FILE FAXI RANK ON MEYIWA MAINA ANGA - HAMMERSDALE, 22065P22065P0052043, KZNBRCDBN0000720 ROUTE 7, UMPUMALANGA TAXI RANK TO HAMMARSDALE AND ELANGENI INDUSTRIES FROM (ORI MPUMALANGA - HAMMERSDALE, 22065P22065P0052043, KZNBRCDBN0000720 ROUTE 7, TURN RIGHT P385, RIGHT TURN KELY ROAD, TURN LEFT ANDERSON ROAD ELANGENI INDUSTRIES AND RETURN BACK ON THE SAME ROUTE TO ALL UNITS WITHIN MPUMALANGA (INCLUDING EMALANGENI) MPUMALANGA TAXI RANK TO PINETOWN FROM: MPUMALANGA TAXI RANK ON MEYIW, ROAD, LEFT TURN RIGHT P385, RIGHT TURN RIGHT 74095 STREET, TURN RIGHT P385, TURN RIGHT AND ROUTE 8.MPUMALANGA TAXI RANK TO RIGH	7) 1	Type of appli	cation: NEW OPERATING LICENCE	8)	Operating Licence N	umber: NOTAVAILABLE
 16.LADYSMITH TO BERGVILLE INBOUND: FROM LYELL STREET TAXI RANK, TURN LEFT INTO LYEL STREET, ALONG LYELL STREET, TURN LEFT INTO N11, ALONG N11, TURN RIGHT INTO R616, PRI ALONG R616, TURN LEFT INTO WEST STREET, ALONG WEST STREET, TURN LEFT INTO APPROVED RANK IN BERGVILLE OUTBOUND: FROM APPROVED TAXI RANK IN BERGVILLE, INTO HIGH STREET TURN RIGHT INTO SHAWATT STREET, TURN RIGHT INTO SOUTH STREET, TURN LEFT INTO KING STREET, TURN RIGHT INTO R74, TURN RIGHT INTO SOUTH STREET, TURN LEFT INTO KING STREET, TURN RIGHT INTO R74, TURN RIGHT INTO R616, PROCEED ALONG R616, TURN LEFT INTO NR NGHT INTO SHAWATT STREET, TURN RIGHT INTO SOUTH STREET, TURN RIGHT INTO STAR ROUTE 6. MPUMALANGA TAXI RANK TO MATATIELE INDOUND FORWARD ORIGIN: MPUMALANGA RANK, TURN RIGHT TO MEYIWA ROAD, TURN LEFT TO GEORGEDALE ROAD, JOIN R103, N3 TO PIETERMARITZBURG, TURN OFF TO R66 UMLAAS ROAD ROUTE: RICHMOND, IXOPO, UMZIMKHOLU, KOKSTAD TO OFFLOAD. DESTINATION: MATATIELE, MARKET STREET, STATION ROAD, MARKET ROAD, 56 TO UMLAAS ROAD ROUTE: WILAAS ROAD, CAMPERDOWN, CATO RIDGE GEORGEDALE DESTINATION: MATATIELE, MARKET STREET, STATION ROAD, MARKET ROAD, 56 TO UMLAAS ROAD ROUTE: RICHMOND, IXOPO, UMZIMYA MAIN ROAD, TURN LEFT 2011 STREET, TURN RIGHT 7409 STREET, TURN RIGHT P385, RIGHT TURN KELY ROAD, TURN LEFT ANDERSON ROAD ELANGENI MPUMALANGA - HAMMERSDALE, 22065P02052043, KZNBRCDBN000720 ROUTE 7. MPUMALANGA TAXI RANK TO HAMMARSDALE AND ELANGENI INDUSTRES FROM (ORI MPUMALANGA - HAMMERSDALE, 22065P22066F00052043, KZNBRCDBN000721 ROUTE 3. MPUMALANGA TAXI RANK TO PINETOWN FROM: MPUMALANGA TAXI RANK NO MEYIWA AND ROAD, TURN LEFT TURN RIGHT 7409 STREET, TURN RIGHT P385, RIGHT TURN KELY ROAD, TURN LEFT ANDERSON ROAD ELANGENI INDUSTRES AND RETURN BACK ON THE SAME ROUTE TO ALL UNITS WITHIN MPUMALANGA (INCLUDING EMALANGENI) MPUMALANGA - PINETOWN, 22065P22066F00052043, KZNBRCDBN0000721 ROUTE 3. MPUMALANGA TAXI RANK TO PINETOWN FROM: MPUMALANGA TAXI RANK ON MEYIWA ROAD, TURN RIGHT NO STREET, TURN RIGHT 74095 STREET, TURN RIGHT NO MI 3. PASS EVERTON, MAYTIM	9) V	Vehicle Type	: MINIBUS	10)	1 X 12 (SEATED) + 0	(STANDING)
 STREET, ALONG LYELL STREET, TURN LEFT INTO N11, ALONG N11, TURN RIGHT INTO R616, PRI ALONG R616, TURN LEFT INTO R74, TURN LEFT INTO KINGSWAY STREET, TURN RIGHT INTO WEST STREET, ALONG WEST STREET, TURN LEFT INTO APPROVED T RANK IN BERGVILLE, INTO HIGH STREET TURN RIGHT INTO SMOTH STREET, TURN RIGHT INTO RYAWATT STREET, TURN RIGHT INTO SOUTH STREET, TURN RIGHT INTO R74, TURN RIGHT INTO R616, PROCEED ALONG R616, TURN LEFT INTO NING STREET, TURN RIGHT INTO R74, TURN RIGHT INTO R616, PROCEED ALONG R616, TURN LEFT INTO NING STREET, TURN RIGHT INTO R74, TURN RIGHT INTO R616, PROCEED ALONG R616, TURN LEFT ING NING NUTRA ILEFT INTO NING STREET, TURN RIGHT INTO R74, TURN RIGHT INTO R616, PROCEED ALONG R616, TURN LEFT ING NUTRA ILEFT INTO NING STREET, TURN RIGHT INTO R74, TURN RIGHT INTO R616, PROCEED ALONG R616, TURN LEFT ING NUTRA ILEFT INTO NING ANALEFT INTO R616, PROCEED ALONG R616, TURN LEFT INTO NING NUTRA ILEFT INTO NING ANALET TAXI RANK MEPUMALANGA - MATATIELE, 22065P22019010052040, KZNBRCDBN0000717 ROUTE & RICHMOND, IXOPO, UMZIMKHULU, KOKSTAD TO OFFLOAD. DESTINATION: MATATIELE TAXI RANK TS TREET, STATION ROAD, INTO MATATIELE TAXI RANK OUTI RETURN ORIGIN: MATATIELE TAXI RANK, STATION ROAD, MARKET ROAD, 56 TO UMLAAS ROAD ROUTE: UMLAAS ROAD. CAMPERDOWN, CATO RIDGE GEORGEDALE DESTINATION: MATATIELE TAXI RANK, STATION ROAD, MARKET ROAD, 56 TO UMLAAS ROAD ROUTE: UMLAAS AXI RANK NTO HAMMARSDALE, AND ELANGENI INDUSTRIES FROM (ORI MPUMALANGA - HANIMERSDALE, 22065P22065P00052043, KZNBRCDBN000720 ROUTE 7. MPUMALANGA TAXI RANK NTO HAMARSDALE AND ELANGENI INDUSTRIES FROM (ORI MPUMALANGA - AXI RANK NTO HAMMARSDALE AND ELANGENI INDUSTRIES FROM (ORI MPUMALANGA TAXI RANK NTO HAMARSDALE, AND ALDRASON ROAD ELANGENI INDUSTRIES ROM DA ELANGENI INDUSTRIES AND RETURN BACK ON THE SAME ROUTE TO ALL UNITS WITHIN MPUMALANGA (INCLUDING EMALANGAN TAXI RANK TO HAMARSDALE, AND ELANGENI INDUSTRIES ROM DA ELANGENI MODING MALANGA TAXI RANK NTO HEXEST TURN RIGHT TAND SURH RIGHT ANDO	11) 1	Region: UTH	UKELA	-		
INBOUND. FROM LYELL STREET TAXI RANK TURN LEFT INTO QUEEN STREET, TURN INTO LYELL STREET, LEFT INTO CRAWSHAW ROAD, CRAWSHAW ROAD TURN INTO NEWCASTLE ROAD INTO N11 AND PROCEED ALONG NEWCASTLE ROAD N11 AND TURN LEFT INTO ATTEN STREET AND TURN INTO KIRKLAND STREET TURN RIGHT INTO NEWCASTLE RANK INTO TERMINUS STREE. OUTBOUND.		 16.LADYSMITH TO BERGVILLE INBOUND: FROM LYELL STREET TAXI RANK, TURN LEFT INTO LYELL STREET, ALONG LYELL STREET, TURN LEFT INTO N11, ALONG N11, TURN RIGHT INTO R616, PROCEE ALONG R616, TURN LEFT INTO R74, TURN LEFT INTO KINGSWAY STREET, TURN RIGHT INTO SOUTH STREET, TURN LEFT INTO WEST STREET, ALONG WEST STREET, TURN LEFT INTO APPROVED TAXI RANK IN BERGVILLE OUTBOUND: FROM APPROVED TAXI RANK IN BERGVILLE, INTO HIGH STREET, TURN RIGHT INTO SHAWATT STREET, TURN RIGHT INTO SOUTH STREET, TURN LEFT INTO KINGSWA STREET, TURN RIGHT INTO R74, TURN RIGHT INTO R616, PROCEED ALONG R616, TURN LEFT INTO R103, TURN LEFT INTO N11, INTO LYELL STREET, TURN RIGHT INTO LVELL STREET TAXI RANK MPUMALANGA - MATATIELE, 22065P22019010052040, KZNBRCDBN0000717 ROUTE 6. MPUMALANGA TAXI RANK TO MATATIELE INBOUND FORWARD ORIGIN: MPUMALANGA TAXI RANK, TURN RIGHT TO MEYIWA ROAD, TURN LEFT TO GEORGEDALE ROAD, JOIN R103, N3 TO PIETERMARITZBURG, TURN OFF TO R56 UMLAAS ROAD ROUTE: RICHMOND, IXOPO, UMZIMKHULU, KOKSTAD TO OFFLOAD. DESTINATION: MATATIELE, MARKET STREET, STATION ROAD, INTO MATATIELE TAXI RANK OUTBOUN RETURN ORIGIN: MATATIELE, Z005P2205P20052043, KZNBRCDBN0000720 ROUTE: UMLAAS ROAD, CAMPERDOWN, CATO RIDGE GEORGEDALE DESTINATION: MPUMALANGA TOWNSHIP AND EMALANGENI MPUMALANGA TAXI RANK ON MEYIWA MAIN ROAD, TURN LEFT 2011 STREET, TURN RIGHT 74095 STREET, TURN RIGHT P385, RIGHT TURN KELY ROAD, TURN LEFT 2011 STREET, TURN RIGHT 74095 STREET, TURN RIGHT P385, RIGHT TURN KELY ROAD, TURN LEFT ANDERSON ROAD ELANGENI INDUSTRIES AND RETURN BACK ON THE SAME ROUTE TO ALL UNITS WITHIN MPUMALANGA (INCLUDING EMALANGENI) MPUMALANGA TAXI RANK ON MEYIWA MAIN ROAD, TURN LEFT ANDERSON ROAD ELANGENI INDUSTRIES AND RETURN BACK ON THE SAME ROUTE TO ALL UNITS WITHIN MPUMALANGA (INCLUDING EMALANGENI) MPUMALANGA TAXI RANK ON THE SAME ROUTE TO ALL UNITS WITHIN MPUMALANGA (INCLUDING EMALANGENI) MPUMALANGA - PINETOWN, 22065P2206RK00052046, KZNBRCDBN0000721 ROUTE 8.MPUMALANGA TAXI RANK TO PINETOWN FROM: MPUMALANGA TAXI RANK ON MEYIWA MAI ROAD, TURN LE			HT INTO R616, PROCEED RN RIGHT INTO SOUTH INTO APPROVED TAXI , INTO HIGH STREET, RN LEFT INTO KINGSWAY 616, TURN LEFT INTO REET TAXI RANK GIN: MPUMALANGA TAXI OIN R103, N3 TO E TAXI RANK OUTBOUND TO UMLAAS ROAD) TRIES FROM (ORIGIN): TURN RIGHT 74095 ROAD ELANGENI MPUMALANGA RANK ON MEYIWA MAIN 85, TURN RIGHT N3, LEFT , RIGHT ANDERSON	
FROM LYELL STREET TAXI RANK TURN LEFT INTO QUEEN STREET, TURN INTO LYELL STREET, LEFT INTO CRAWSHAW ROAD, CRAWSHAW ROAD TURN INTO NEWCASTLE ROAD INTO N11 AND PROCEED ALONG NEWCASTLE ROAD N11 AND TURN LEFT INTO ATTEN STREET AND TURN INTO KIRKLAND STREET TURN RIGHT INTO NEWCASTLE RANK INTO TERMINUS STREE. OUTBOUND.	12.2	_				
FROM NEWCASTLE TAXI RANK IN TERMINUS STREET AND TURN LEFT INTO KIRKLAND STREET, RIGHT INTO ATTEN STREET, TURN RIGHT INTO NEWCASTLE ROAD N11. PROCEED ALONG NEW ROAD N11 TURN RIGHT INTO THOMPSON ROAD ALONG THOMPSON ROAD INTO ILLING ROAD A DROP AND TURN RIGHT INTO ALFRED STREET AND TURN LEFT INTO CRAWSHAW ROAD INTO L		FROM LYI LEFT INTO PROCEED KIRKLAND OUTBOUN FROM NE RIGHT IN ROAD N1	ELL STREET TAXI RANK TURN LEFT INTO (O CRAWSHAW ROAD, CRAWSHAW ROAD T O ALONG NEWCASTLE ROAD N11 AND TUR O STREET TURN RIGHT INTO NEWCASTLE ND. WCASTLE TAXI RANK IN TERMINUS STREE TO ATTEN STREET, TURN RIGHT INTO NEW 1 TURN RIGHT INTO THOMPSON ROAD ALC	URN I RANK ET ANI VCAS ⁻ DNG T	INTO NEWCASTLE RO T INTO ATTEN STREI INTO TERMINUS ST D TURN LEFT INTO KI FLE ROAD N11. PROC HOMPSON ROAD INT	DAD INTO N11 AND ET AND TURN INTO REE. RKLAND STREET, TURN EED ALONG NEWCASTLE O ILLING ROAD AND

		transport Department: Transport Province of KwaZulu-Natal	GAZETTE LGKZNG74-2018-JAN REGION: ALL
12.3	LADYSMI	TH TO GREYTOWN.	
	INBOUND).	
	LEFT INT	ELL STREET TAXI RANK TURN LEFT INTO QUEEN STREET, TURN INT O N11 AND PROCEED ALONG N11 AND INTO R103 AND TURN LEFT IN ID TURN RIGHT INTO BELL STREET, TURN INTO UMHLANGEINI TAXI F	ITO R74 INTO MUDEN
	OUTBOU	ND.	
	PROCEEL	IHLANGENI TAXI RANK TURN RIGHT INTO BELL STREET, TURN LEFT D ALONG MUDEN ROAD AND TURN INTO R74 TURN RIGHT INTO R103 N LEFT INTO N11 AND PROCEED ALONG N11, TURN INTO LYELL STR	PROCEED ALONG R103
12.4	LADYSMI	TH TO HARRISMITH.	
	INBOUND).	
	TURN RIG TURN LEF ROAD, IN	ELL STREET TAXI RANK, TURN LEFT INTO QUEEN STREET, TURN LE GHT INTO PORT ROAD, OR FROM LYELL STREET TAXI RANK, TURN LI FT INTO LYELL STREET, TURN RIGHT INTO KING STREET, ALONG KIN TO HARRISMITH ROAD R103, PROCEED ALONG HARRISMITH ROAD F 03, INTO HARRISMITH TAXI RANK IN MARCLEECHNIA STREET.	EFT INTO QUEEN STREET, NG STREET, INTO PORT
	оитвои	ND.	
	HARRISM	RRISMITH TAXI RANK IN MARCHECHNIA STREET CORNER, GARVOD IITH STREET ROAD R103, PROCEED ALONG HARRISMITH ROAD R103 REET, ALONG KING STREET, TURN RIGHT INTO LYELL STREET RANK	3, INTO PORT ROAD, INTO
12.5	MAGISTE	BUKO ON CASUAL TRIPS FROM THE TEACHERS TRAINING COLLEGE RIAL DISTRICT OF KLIPRIVER TO POINTS WITHIN A RADIUS OF 450 (I LOMETRES THEREFROM AND RETURN TO THE TEACHERS TRAINING	FOUR HUNDRED AND
12.6	INBOUND).	
		ELL STREET TAXI RANK, TURN LEFT INTO QUEEN STREET, TURN LE FT INTO R103, PROCEED R103 INTO HARDING STREET, TURN LEFT IN	
	OUTBOU	ND.	
	STREET,	TCOURT TAXI RANK, TURN LEFT INTO ALEXANDRA STREET, TURN L INTO R103, PROCEED ALONG R103, TURN LEFT INTO N11, INTO LYEL AND TURN RIGHT INTO LYELL STREET TAXI RANK.	
12.7	TURN LEF	ELL STREET TAXI RANK TURN LEFT INTO QUEEN STREET, TURN LEF FT INTO N11 AND PROCEED ALONG N11, TURN RIGHT INTO R616 PRO FT INTO WINTERTON ROAD R616 PROCEED AND TURN LEFT INTO R ON TAXI RANK.	OCEED ALONG R616
	TURN RIG	ND: NTERTON TAXI RANK TURN LEFT INTO R74, TURN RIGHT INTO R600 GHT INTO R616 TURN LEFT INTO R103 TURN LEFT INTO N11 AND PRC O LYELL STREET UNTIL THE TAXI RANK.	

	transport Department: Transport Province of KwaZulu-Natal	GAZETTE LGKZNG74-2018-JAN REGION: ALL
12.8	LADYSMITH TO COLENSO.	
	INBOUND.	
	FROM LYELL STREET TAXI RANK, TURN LEFT INTO QUEEN STREET, TURN L ALONG LYELL STREET, TURN LEFT INTO N11, ALONG N11, INTO R103, PROC LEFT INTO R74, PROCEED ALONG R74, TURN LEFT INTO RETIEF STREET, TU STREET, TURN RIGHT INTO COLENSO TAXI RANK.	CEED ALONG R103, TURN
	OUTBOUND.	
	FROM COLENSO TAXI RANK, TURN LEFT INTO VALLEY STREET, TURN RIGH RIGHT INTO RETIEF STREET, TURN RIGHT INTO PRETORIUS STREET, TURN INTO R103, PROCEED ALONG R103, TURN LEFT INTO N11, INTO LYELL STRE LYELL STREET TAXI RANK.	I INTO R74, TURN RIGHT
12.9	LADYSMITH TO DUNDEE.	
	INBOUND.	
	FROM LYELL STREET TAXI RANK TURN LEFT INTO QUEEN STREET, TURN IN INTO CRAWSHAW ROAD INTO NEWCASTLE ROAD N11 PROCEED ALONG NE TURN RIGHT INTO R602 ROAD ELANDSLAAGTE ALONG R602 ROAD TURN RI RIGHT INTO R68 KARILANDMAN STREET, TURN LEFT INTO VICTORIA STREE STREET AND PROCEED ALONG SMITH STREET AND TURN LEFT INTO DUND	WCASTLE ROAD N11 AND GHT INTO R614 AND TURN T, TURN LEFT INTO SMITH
	OUTBOUND.	
	FROM DUNDEE TAXI RANK TURN RIGHT INTO SMITH STREET, TURN INTO SI INTO VICTORIA STREET R68. VICTORIA STREET R68 TURN RIGHT INTO KAF TURN LEFT INTO R614 AND PROCEED ALONG R614 TURN LEFT INTO R602. NEWCASTLE ROAD N11 AND PROCEED ALONG NEWCASTLE ROAD N11 TUF ROAD. FROM THOMPSON ROAD TURN INTO ILLING ROAD AND DROP OFF A ALFRED STREET PROCEED ALONG ALFRED STREET AND TURN LEFT INTO LYELL TAXI RANK.	RILANDMAN STREET R68 TURN LEFT INTO RN LEFT INTO THOMPSON AND TURN RIGHT INTO



Department: Transport **Province of KwaZulu-Natal**



REGION: ALL

12.10 LADYSMITH TO QWAQWA INBOUND FROM: LYELL STREET TAXI RANK, TURN LEFT INTO QUEEN STREET, TURN LEFT INTO DEATE STREET, INTO HARRISMITH ROAD, TURN LEFT INTO HARRISMITH R103, ALONG HARRISMITH R103 ROAD, INTO R527 PROCEED R527, TURN LEFT INTO MOMLOOT STREET QWAQWA, PROCEED ALONG MAMLOOT STREET INTO PHUTHADITSHABA CORNER MAMDOI STREET AND MOTEBANG STREET TAXI RANK IN QWAQWA OUTBOUND FROM APPROVED TAXI RANK IN PHUTHADITSHABA, CORNER MAMDOI STREET AND MOTEGANG STREET, INTO MAMPOI STREET, TURN RIGHT INTO R527 ROAD, PROCEED ALONG R527 ROAD, INTO MARCKECHNIA STREET, INTO HARRISMITH ROAD R103, PROCEED ALONG HARRISMITH R103, INTO PORT ROAD, INTO KING STREET, TURN LEFT INTO LYELL STREET, TURN RIGHT INTO LYELL STREET TAXI RANK MPUMALANGA - PIETERMARITZBURG, 22065P22068T10052032, KZNBRCDBN0000710 ROUTE 1.MPUMALANGA - PIETERMARITZBURG (VIA CHURCH STREET)INBOUND: FROM MPUMALANGA, P385, N3, N3/P338 (UMLAAS ROAD) INTERCHANGE, N3, MARKET ROAD INTERCHANGER, N3, BHAMBATHA (GREYTOWN), CHURCH, MASUKWANA (EAST), BOOM STREET TO BOOM / RETIEF TAXI TERMINAL (KPC0013)OUTBOUND: FROM BOOM / TAXI TERMINAL (KPC0013). BOOM STREET. MASUKWAŇA STREÉT (EAST), ECHO ROAD, ORTHMANN, N3, N3/P338 (UMLÁAS ROAD), INTÉRCHANGE, N3, P385ALTERNATIVE - INBOUND(A) P385, N3, P418, CHURCH STREET, VR PLANK SQUARE (CAMPERDOWN TAXI RANK KPX0021, VR PLANK SQUARE, SHEPSTONE, BISHOP, P418, N3 / P338 (UMLAAS ROAD) INTERCHANGE, N3, MARKET ROAD INTERCHANGE, N3, BHAMBATHA (GREYTOWN), CHURCH STREET, MASUKWANA (EAST), BOOMP385, N3, P418, CHURCH STREET, VR PLANK SQUARE (CAMPERDOWN TAXI RANK KPX 0021), VR PLANK SQUARE, SHEPSTONE, BISHOP, P418, N3 / P338 (UMLAAS ROAD), INTERCHANGE, N3, MARKET ROAD INTERCHANGE, N3, ARMITAGE, CHATTERTON, BOSHOFF, BOOM STREET, RETIEF STREET, PIETERMARITZ STREET, PINE STREET, BOOM STREET ALTERNATIVE OUTBOUND BOOM STREET, MASUKWANA (EAST), ECHO, ORTHMANN, N3, N3 / P338 (UMLAAS ROAD) INTERCHANGE, P418, CHURCH STREET, VR PLANK SQUARE, SHEPSTONE, BISHOP P418, N3, P385RESTRICTIONSALONG MARKET ROAD, OFF-RAMP TO MARKET ROAD, ON-RAMP, ONLY OFFLOADING OF PASSENGERS IS PERMITTED. THE LOADING OF PASSENGERS ALONG THIS SECTION OF THE ROUTE IS NOT PERMITTED MPUMALANGA - CAMPERDOWN, 22065P22065F10052033, KZNBRCDBN0000711 ROUTE 2.MPUMALANGA CAMPERDOWN INBOUND: FORWARD FROM: MPUMALANGA ROUTE: P385, N3, P418, CHURCH STREET, VR PLANK SQUARE TO: CAMPERDOWN TAXI RANK ADJACENT TO CAMPERDOWN STATION (KPC 0021)OUTBOUND: RETURN FROM: CAMPERDOWN TAXI RANK ADJACENT TO CAMPERDOWN STATION (KPC0021)ROUTE: VR PL. 12.11 WATERSMEET TO LADYSMITH / LYELL STREET TAXI RANK. INBOUND. FROM APPROVED WATERSMEET TAXI RANK INTO WATERSMEET ROAD, LOAD, HLATHINI LOAD, GCABHANE LOAD, GCIZELA LOAD, PROCEED WITH WATERSMEET ROAD, TO PEACE TOWN, OFF LOAD PASSENGERS AND PROCEED WITH WATERSMEET ROAD, TURN LEFT INTO R103 HARRISMITH ROAD, ALONG HARRISMITH ROAD, TURN LEFT INTO PORT ROAD, ALONG PORT ROAD TURN LEFT INTO KEATE STREET, PROCEED INTO ALEXANDRA STREET, ALONG ALEXANDRA STREET, TURN RIGHT INTO LYELL STREET, ALONG LYELL STREET, TURN LEFT INTO LYELL STREET TAXI RANK. OR. FROM HARRISMITH ROAD INTO KING STREET ALONG KING STREET. TURN LEFT LYELL STREET. ALONG LYELL STREET, TURN RIGHT INTO LYELL STREET TAXI RANK OUTBOUND. FROM LYELL STREET TAXI RANK, TURN LEFT INTO QUEEN STREET, LEFT INTO LYELL STREET, ALONG LYELL STREET, TURN RIGHT INTO KING STREET, INTO PORT ROAD, INTO HARRISMITH ROAD, INTO R103, TURN RIGHT INTO WATERSMEET ROAD, PROCEED TO PEACETOWN LOAD, PROCEED INTO WATERSMEET ROAD INTO GCIZELA OFF LOAD AND LOAD INTO GCABHANE OFF LOAD AND LOAD. TO HLATHINI OFFLOAD AND LOAD. OR FROM LYELL STREET TAXI RANK, TURN LEFT INTO QUEEN STREET, ALONG QUEEN STREET, TURN LEFT INTO KEAT STREET, TURN RIGHT INTO PORT ROAD INTO HARRISMITH ROAD, INTO R103, TURN

LEFT INTO KEAT STREET, TURN RIGHT INTO PORT ROAD INTO HARRISMITH ROAD, INTO R103, TURN RIGHT WATERSMEET ROAD, PROCEED TO PEACE TOWN, LOAD PASSENGERS, PROCEED INTO WATERSMEET ROAD, INTO GCIZELA, OFF LOAD AND LOAD PASSENGERS INTO GCABHANE OFF LOAD AND LOAD PASSENGERS TO HLATHINI OFF LOAD AND LOAD PASSENGERS.



Transport

GAZETTE LGKZNG74-2018-JAN

Province of KwaZulu-Natal

REGION: ALL

12.12 FROM APPROVED TAXI RANK IN MATHONDWANE TAXI RANK TO STATION POINT IN NGOGO THROUGH DRIEFONTEIN ROAD D837, FROM NGOGO ALONG DRIEFONTEIN ROAD, D837, TURN OFF RANJIESVLAKTE, LOAD AND OFF LOAD, ALONG DRIEFONTEIN ROAD D837 GUDLINTABN TURN OFF LOAD AND OFFLOAD ALONG DRIEFONTEIN ROAD, TURN LEFT INTO WATERSHED AND BALDASKRAAL LOAD AND OFF LOAD AND BACK TO DRIEFONTEIN ROAD D837, ALONG DRIEFONTEIN ROAD D837, INTO DOORNHOEK, TURN OFF LOAD AND OFF LOAD ALONG DRIEFONTEIN ROAD D837 MTATENI, TURN OFF, LOAD AND OFF LOAD, ALONG DRIEFONTEIN ROAD, D837 NTSHALINSTHALI, TURN OFF, LOAD AND OFF LOAD, ALONG DRIEFONTEIN ROAD, D837, TURN INTO NEWCASTLE ROAD N11, TURN LEFT INTO THOMPSON ROAD, ALONG THOMPSON ROAD INTO ILLING ROAD, OFF LOAD AND TURN RIGHT INTO ALFRED STREET, TURN LEFT INTO CRAWSHAW ROAD INTO LYELL STREET AND TURN LEFT INTO LYELL STREET TAXI RANK. ALTERNATIVELY FROM ALFRED STREET TURN LEFT INTO MURCHISON STREET, TURN LEFT INTO KING STREET, TURN LEFT INTO LYELL STREET, TURN RIGHT INTO LYELL STREET TAXI RANK, AND BACK TO ILLING ROAD FROM ILLING ROAD TAXI RANK TURN LEFT INTO ILLING ROAD, TURN RIGHT INTO ALFRED STREET ALONG ALFRED STREET TURN RIGHT INTO NEWCASTLE ROAD, ALTERNATIVELY FROM ILLING ROAD TAXI RANK TURN RIGHT INTO ILLING ROAD INTO THOMPSON ROAD, TURN RIGHT INTO NEWCASTLE ROAD N11, TURN LEFT INTO DRIEFONTEIN D837 ROAD ALONG DRIEFONTEIN ROAD INTO NTSHALINTSHALI TURN OFF AND LOAD AND OFFLOAD INTO MTATCNI TURN OFF LOAD AND OFFLOAD, ALONG DRIEFONTEIN ROAD D837 TO DOORNHOEK TURN OFF LOAD AND OFFLOAD, ALONG DRIEFONTEIN ROAD TURN RIGHT INTO WATERSHED AND BALDASKRAAL LOAD AND OFFLOAD BACK TO DRIEFONTEIN ROAD, TURN RIGHT INTO DRIEFONTEIN ROAD AND TURN OFF TO GUDLINTABA LOAD AND OFFLOAD, DRIEFORNTEIN ROAD, RANJIESVLAKTE TURN OFF LOAD AND OFFLOAD INTO NGOGO BACK TO MATHONDWANE TAXI RANK AS PER FORWARD ROUTE. LADYSMITH TO JOHANNESBURG: 12.13 FROM LADYSMITH, ALEXANDRA STREET, VIA FORBES STREET, QUEEN STREET, LYELL STREET, KING STREET, PORT STREET, R103 TO N3, VIA HARRISMITH, WARDEN, VILLIERS, HEIDELBERG, DROP AT VOSLOORUS TO JOHANNESBURG, VIA M2 WEST TO HARROW ROAD, COMMISSIONER STREET, RISSIK STREET TO PARK CITY WHERE DROP AND RETURNED TO THE SAME ROUTE BACK TO LADYSMITH. 12.14 LADYSMITH TO DURBAN INBOUND: FROM LYELL STREET TAXI RANK TURN LEFT INTO QUEEN STREET, TURN INTO LYELL STREET, TURN INTO N11 AND INTO R103 AND PROCEED ALONG R103 TURN LEFT INTO N3 AND PROCEED ALONG AND TURN LEFT INTO PINETOWN OLD MAIN ROAD, TURN INTO CROMPTON ROAD AND DROP OFF ALONG CROMPTON ROAD BACK INTO N3 PROCEED ALONG N3 INTO OLD DUTCH ROAD TURN INTO ALICE STREET TURN LEFT INTO UMNGENI ROAD AND PROCEED AND TURN LEFT INTO OSBORNE STREET TAXI RANK. OUTBOUND: FROM OSBORNE STREET TAXI RANK TURN LEFT INTO FIRST AVENUE AND JOIN EPSOME ROAD INTO UMNGENI ROAD AND TURN RIGHT INTO LEOPOLD STREET, JOIN N3 AND PROCEED ALONG N3 AND TURN RIGHT INTO N11 TURN INTO LYELL STREET TAXI RANK. 12.15 EZAKHENI E SECTION TO LADYSMITH/LYELL STREET TAXI RANK. INBOUND. FROM APPROVED TAXI RANK AT SECTION E SUPERMARKET, CHIEF LUTHULI STREET TURN RIGHT INTO MOSES MABIDA STREET, TURN LEFT INTO P333 ROAD, TURN RIGHT INTO PIETERS ROAD, TURN LEFT TO HELPMEKAAR ROAD, DANSKRAAL LOAD AND OFFLOAD, PROCEED TO HELPMEKAAR ROAD, TURN LEFT INTO NEWCASTLE ROAD AND TURN LEFT INTO THOMPSON ROAD, ILLING ROAD LOAD AND OFF LOAD, TURN RIGHT INTO ALFRED STREET, TURN LEFT INTO CRAWSHAW ROAD INTO LYELL STREET TURN LEFT INTO LYELL STREET, ALTERNATIVELY, PROCEED ALONG ALFRED STREET TURN LEFT INTO MURCHISON STREET OFF LOAD ALONG MURCHISON AND TURN LEFT INTO KING STEED AND LEFT INTO LYELL STREET AND TURN RIGHT INTO LYELL STREET TAXI RANK. OUTBOUND. FROM ILLING ROAD TAXI RANK, TURN RIGHT INTO ALFRED STREET, TURN RIGHT INTO NEWCASTLE ROAD N11, TURN LEFT INTO DRIEFONTEIN ROAD, TURN LEFT INTO D287 ROAD ALONG D287 OFFLOAD AND LOAD. TURN LEFT OR RIGHT INTO ESIDAKENI BURFORD TAXI RANK. NB: LOAD AND OFFLOAD AT APPROVED AREAS ONLY.

		transport Department: Transport Province of KwaZulu-Natal	GAZETTE LGKZNG74-2018-JAN REGION: ALL
12.16	EZAKHEN	II E SECTION TO PIETERS INDUSTRIAL AREA.	
	INBOUND.		
	ALONG M	CTION E SUPERMARKET, CHIEF LUTHULI STREET TURN LEFT II OSES MABIDA STREET, ALONG MOSES MADIBA, TURN RIGHT II HOLIHLANHLA INTO PIETERS INDUSTRIAL AREA.	
	OR		
	STREET, A PIETERS I	CTION E SUPERMARKET, CHIEF ALBERT LUTHULI STREET, TUF ALONG MOSES MADIBA STREET, TURN LEFT INTO P333 ROAD, INDUSTRIAL AREA.	
12.17	MATIWAN	IESKOP TO LADYSMITH / ILLING ROAD TAXI RANK.	
	INBOUND.		
	D498 ROA ROAD N11 N11 NEWO NEWCAST	YISI SCHOOL MATIWANESKOP TAXI RANK, TURN LEFT OR RIGH AD INTO COLLINGSPASS ROAD, ALONG COLLINGS PASS ROAD 1, ALONG N11 ROAD TURN OFF ELANDSLAAGTE, LOAD AND OF CASLTLE ROAD AND TURN OFF AT MATIWANE STATION, LOAD TLE ROAD. TURN OFF ENDAKANE LOAD AND OFF LOAD AND PF D TURN LEFT INTO THOMPSON ROAD AND TURN INTO ILLING F	TURN LEFT INTO NEWCASTLE F LOAD AND PROCEED WITH AND OFF LOAD ALONG ROCEED WITH NEWCASTLE
	ALTERNA	TIVE.	
		ING ROAD TURN RIGHT INTO ALFRED STREET, PROCEED AND D TURN INTO LYELL STREET TAXI RANK.	TURN LEFT INTO CRAWSAW
	OUTBOUN	ND.	
	NEWCAST ROAD AND WITH NEW AND TURN	ING ROAD TAXI RANK TURN RIGHT INTO ALFRED STREET PRO TLE ROAD. ALTERNATIVELY, FROM ILLING ROAD TAXI RANK TU D TURN RIGHT INTO NEWCASTLE ROAD, OFF LOAD AND LOAD VCASTLE ROAD INTO MATIWANE STATION OFFLOAD AND LOAE N LEFT INTO COLLINGS PASS ROAD AND TURN LEFT INTO D498 DNG D498 AND TURN LEFT INTO VEYISI SCHOOL, MATICANESK	JRN RIGHT INTO THOMPSON AT ENDAKANE AND PROCEED ALONG NEWCASTLE ROAD BROAD AND OFFLOAD AND
12.18	ROSBOON	M TO LADYSMITH / LYLEE STREET TAXI RANK.	
	INBOUND.		
	AND TURN	ROSBOOM TAXI RANK D367 INTO SKIETDRIEFT ROAD OR PROC N LEFT INTO R103 OFFLOAD AND LOAD OR ALONG SKIETDRIFT POORT, TURN INTO R103 AND TURN RIGHT INTO N11 AND TURN	OFFLOAD AND LOAD, TURN
	INBOUND.		
		INSIMBINI TAXI RANK IN ROSBOOM GOODHOPE D367 TURN LEF D TURN RIGHT INTO N11 INTO LYELL STREET TAXI RANK.	T INTO R103 OFFLOAD AND
	OUTBOUN	ND.	
	STREET IN TURN INT RIGHT INT	LYELL STREET TAXI RANK TURN LEFT INTO QUEEN STREET AN NTO N11 AND TURN LEFT INTO R103 ROAD AND TURN RIGHT IN O KIPOORT, OFFLOAD AND LOAD ALONG KLIPOORT AND TURN TO ROSBOOM TAXI RANK. ALTERNATIVELY, FROM R103 ROAD AND LOAD THEN PROCEED INTO INSIMBINI TAXI RANK, GOOD	ITO SKIETDRIFT ROAD AND I INTO D367 ROAD AND TURN TURN RIGHT INTO D367

	transport Department: Transport Province of KwaZulu-Natal	GAZETTE LGKZNG74-2018-JAN REGION: ALL
12.19	BLUE BANK TO LADYSMITH /LYELL STREET TAXI RANK.	
	INBOUND.	
	A. FROM BLUE BANK STORE TAXI RANK, INTO P187 ROAD, OFF LOAD AND LC LOAD AND LOAD INTO LYELL STREET TAXI RANK.	DAD, TURN INTO N11 OFF
	OUTBOUND.	
	A. FROM LYELL STREET TAXI RANK TURN LEFT INTO QUEEN STREET, LEFT I INTO N11 AND TURN INTO P187 ROAD AND INTO BLUE BANK STORE TAXI RAI	
	INBOUND.	
	B. FROM BLUE BANK STORE TAXI RANK TURN INTO P187, OFF LOAD AND LO. HARRISMITH ROAD R103 TURN LEFT INTO PORT ROAD TURN INTO KING STR LYELL STREET TAXI RANK.	
	OUTBOUND.	
	B. FROM LYELL STREET TAXI RANK TURN LEFT INTO QUEEN STREET AND TU STREET, TURN LEFT INTO PORT ROAD. ALTERNATIVELY FROM LYELL STREE INT QUEEN STREET, TURN LEFT INTO LYELL STREET, RIGHT INTO KING STRI ROAD AND RIGHT ITO HARRISMITH ROAD R103, TURN LEFT INTO P187 ROAD BANK TAXI RANK.	T TAXI RANK, TURN LEFT EET AND TURN INTO PORT
12.20	UMBULWANE TO LADYSMITH / LYELL STREET TAXI RANK	
	INBOUND FROM TSAKANE TAXI RANK COMMUNITY HALL, TURN RIGHT INTO TSAKANE MADIBA ROAD INTO CEMETRY ROAD, TURN LEFT INTO ILLING ROAD, OFFLO, INTO ALFRED STREET, TURN LEFT INTO CRAWSHAW ROAD AND TURN INTO	AD AND LOAD AND TURN
	ALTERNATIVELY, FROM ALFRED STREET TURN LEFT INTO MURCHISON STR KING STREET TURN INTO LYELL STREET TAXI RANK.	EET, TURN LEFT INTO
	OUTBOUND FROM TSAKANE TAXI RANK COMMUNITY HALL, TURN LEFT INTO TSAKANE R PIETERS, TURN LEFT INTO WESTERN GATE INDUSTRIAL AREA IN PIETERS, T STREET, TURN RIGHT INTO PIETERS TAXI RANK.	
	ALTERNATIVELY, FROM PIETERS ROAD TURN LEFT INTO P333 ROAD, TURN INDISTRIAL AREAS IN PIETERS, TURN LEFT INTO BLUE STREET, TURN LEFT I RANK.	

		transport Department: Transport	GAZETTE LGKZNG74-2018-JAN
	ALLANE SALAN	Province of KwaZulu-Natal	REGION: ALL
12.21	31. ACAC	IAVALE TO LADYSMITH VIA LYELL STREET TAXI RANK.	
	INBOUNE).	
	BEGONIA NDOMBA LUPIN AV DLANTUS CELOSIA AZALEA I INTO CAL INTO NEH MOSQUE KHANDAI TURN RIG KHANDAI	PROVED TAXI RANK IN CENTENARY ROAD, TURN RIGHT INTO JUP A ROAD, TURN LEFT INTO MARULA ROAD, TURN LEFT INTO MARUTH , TURN LEFT MARUTH, TURN LEFT ELM PLACE, THEN LEFT INTO CI /ENUES, TURN LEFT TO WILLOW DRIVE RIGHT INTO PROTEA DRIVE S CRESCENT, TURN LEFT INTO PROTEA DRIVE, TURN LEFT INTO CI CRESCENT, TURN LEFT INTO CLEOME DRIVE, TURN RIGHT INTO P DRIVE, TURN RIGHT INTO JANTHA STREET, TURN LEFT INTO KHANI LCUTTA, TURN LEFT INTO DEHLI ROAD, INTO ROSE PARK THROUGH HRU ROAD, TURN LEFT INTO SIMLA ROAD, TURN RIGHT INTO GOA ROAD, TURN RIGHT INTO RIZA AVENUE, TURN LEFT INTO SIMLA R HAR AVENUE, TURN RIGHT INTO RIZA AVENUE, TURN LEFT INTO SIMLA ROAD HAR AVENUE, TURN RIGHT INTO RIZA AVENUE, TURN LEFT INTO SIMLA R HAR AVENUE, TURN RIGHT INTO AGRA ROAD, INTO HIGHLAND ROA GHT INTO QUALITY STREET, TURN LEFT INTO LEOPARD ROAD, TUF HAR AVENUE OVER SHEPSTONE BRIDGE, INTO QUEEN STREET, TUR IK IN LYELL STREET.	H, TURN LEFT INTO CIRCLE ENTENARY ROAD, INTO E, TURN LEFT INTO LEOME DRIVE, RIGHT INTO PROTEA DRIVE, LEFT INTO DAHAR AVENUE, RIGHT HT DEHLI ROAD RIGHT ROAD, TURN RIGHT INTO OAD, TURN LEFT INTO AD, INTO BURMA ROAD, RN RIGHT INTO
	OUTBOU	ND.	
	TURN LE STREET KHANDAI INTO MO THROUG INTO KHA PROTEA DRIVE, R RIGHT IN RIGHT LE LEFT INT	ELL STREET TAXI RANK, TURN RIGHT INTO QUEEN STREET OVER FT INTO KHANDAHAR AVENUE, TURN RIGHT INTO LEONARD ROAD INTO BURMA ROAD, INTO HIGHLAND ROAD, TURN LEFT INTO AGRA HAR AVENUE, TURN RIGHT INTO SIMLA ROAD, TURN LEFT INTO RIZ SQUE ROAD, TURN LEFT INTO GOA ROAD, RIGHT INTO SIMLA ROA H DEHLI ROAD, INTO ROSE PARK, RIGHT INTO DEHLI ROAD, LEFT I ANDAHAR AVENUE, LEFT INTO JANTHA STREET, RIGHT INTO AZALE DRIVE, RIGHT INTO CLEOME DRIVE, LEFT INTO CELOSIA CRESCEN IGHT INTO PROTEA DRIVE, RIGHT INTO DLANTUS CRESCENT, LEFT TO WILLOW DRIVE INTO LUPIN AVENUE, INTO CENTENARY ROAD, EFT INTO MARUTH, THEN CIRCLE NDOMBA, RIGHT INTO MARUTH, F O BEGONIA ROAD, LEFT INTO JUNIPER INTO CENTENARY ROAD TA	, TURN LEFT INTO QUALITY ROAD, TURN RIGHT INTO A AVENUE, TURN LEFT D, LEFT INTO NEHRU ROAD, NTO CALCUTTA, RIGHT A DRIVE, LEFT INTO IT, RIGHT INTO CLEOME I INTO PROTEA DRIVE, RIGHT INTO ELM PLACE, RIGHT INTO MARULA ROAD, AXI RANK IN ACACIAVALE.
12.22	ALONG L PROCEEI LEFT INT TURN LE LANE, TU OUTBOU FROM PII TURN RIC PROCEEI COLENSO	ELL STREET TAXI RANK, TURN LEFT INTO QUEEN STREET, TURN L YELL STREET, TURN LEFT INTO N11, INTO R103, PROCEED ALONG D ALONG N3, TURN RIGHT INTO CHURCH STREET, TURN RIGHT INTO O BOOM STREET, LEFT INTO RETIEF STREET, TURN RIGHT INTO PI FT INTO BOSHOFF STREET, TURN RIGHT INTO CHURCH STREET, T IRN LEFT INTO PIETERMARITZ STREET, TURN LEFT INTO PINE STR ND: NE STREET TAXI RANK, TURN LEFT INTO CHURCH STREET, TURN L GHT INTO VICTORIA STREET, TURN LEFT INTO BOSHOFF STREET, I D ALONG, TURN LEFT INTO N3 FREEWAY, PROCEED ALONG N3 FRI D, OFF JOIN R103, PROCEED ALONG N11, INTO LYELL STREET, ALC TO LYELL STREET TAXI RANK	R103, TURN LEFT INTO N3, TO EAST STREET, TURN IETERMARITZ STREET, URN RIGHT INTO OTTO EET TAXI RANK LEFT INTO WEST STREET, NTO THE CIRCLE, EEWAY, TURN LEFT INTO

		transport Department: Transport Province of KwaZulu-Natal		GAZETTE LGKZNG74-2018-JAN REGION: ALL
12.23	LUSITANIA	TO LADYSMITH / LYELL S	FREET TAXI RANK.	
	INBOUND.			
	PASS ROA ROAD N11 NEWCAST AND TURN INTO THOM STREET, T	D TO MATIWANESKOP, LO , TURN OFF ELANDSLAAG LE ROAD N11, TURN OFF M I OFF ENDAKANE LOAD AN MPSON ROAD INTO ILLING	ANK P39/1 ALONG P39/ ROAD TURN LE AD AND OFF LOAD PASSENGERS, TUF FE ROAD, LOAD AND OFF LOAD PASSE MATIWANESKOP LOAD AND OFF LOAD D OFF LOAD PASSENGERS AND PROC LOAD AND OFF LOAD PASSENGERS, NTO LYELL STREET, TURN LEFT INTO NK.	RN RIGHT INTO NEWCASTLE ENGERS, PROCEED BY PASSENGERS, PROCEED CEED BY N11, TURN LEFT TURN RIGHT INTO ALFRED
	OUTBOUN	D.		
	ROAD N11 ROAD, TUF PROCEED OFF, LOAD LOAD AND MATIWANE	OR FROM ILLING ROAD TA RN RIGHT INTO NEWCASTI , LOAD AND OFF LOAD PR AND OFF LOAD, PROCEE OFF LOAD PASSENGERS,	N RIGHT INTO ALFRED STREET, TURN AXI RANK, TURN RIGHT INTO ILLING RO E ROAD N11, TURN OFF ENDAKANE L OCEED BY NEWCASTLE ROAD N11 TO D BY NEWCASTLE ROAD N11 TO ELAN TURN LEFT INTO COLLINGS PASS RO AD, TURN RIGHT INTO P39/1 ROAD INT	OAD, INTO THOMPSON OAD AND OFF LOAD MATIWANE STATION, TURN IDSLAAGTE, TURN OFF, AD P263, VIA
12.24	JONONOS	KOP TO LADYSMITH / ILLIN	G ROAD TAXI RANK.	
	INBOUND.			
	TURN RIGH ALONG NE PASSENGH PASSENGH LOAD AND ALONG CR	HT INTO NEWCASTLE N11, WCASTLE ROAD N11, TO N ERS, ALONG NEWCASTLE ERS ALONG NEWCASTLE F OFF LOAD, TURN RIGHT II	ONOSKOP HALL TAXI RANK, PROCEEI ELANDSLAAGTE, TURN LOAD AND OF MATIWANE STATION, TURN OFF, LOAD ROAD N11, ENDAKANE TURN OFF, LOA ROAD N11, TURN LEFT INTO THOMPSC NTO ALFRED STREET, TURN LEFT INTO LL STREET, TURN LEFT INTO LYELL S S PER FORWARD ROUTE.	F LOAD PASSENGERS, AND OFF LOAD AD AND OFF LOAD N ROAD, INTO ILLING ROAD, O CRAWSHAW ROAD,
	OUTBOUN	D.		
	ALONG AL RANK, TUF NEWCAST ROAD N11 ELANDSLA	FRED STREET, TURN RIGH RN INTO ILLING ROAD, INTO LE ROAD, N11 ENDAKANE, , MATIWANE STATION, TUP	N LEFT INTO ILLING ROAD, TURN RIGH IT INTO NEWCASTLE ROAD, N11 OR FF D THOMPSON ROAD, TURN RIGHT INTO TURN OFF, LOAD AND OFF LOAD PRO RN OFF, LOAD AND OFF LOAD ALONG I ND OFF LOAD TURN LEFT INTO JONON I RANK.	ROM ILLING ROAD TAXI O NEWCASTLE, ALONG DCEED WITH NEWCASTLE NEWCASTLE ROAD,
12.25	LADYSMIT	H TO WEENEN.		
	INBOUND.			
	ALONG LY	ELL STREET, TURN LEFT II R74, PROCEED ALONG R7	RN LEFT INTO QUEEN STREET, TURN NTO N11, ALONG N11, INTO R103, PRO '4, TURN LEFT INTO ANDRIES PRETOR TO VALLEY STREET TAXI RANK IN WE	CEED ALONG R103, TURN RIUS STREET, TURN LEFT
	OUTBOUN	D.		
	ANDRIES F	PRETORIOUS STREET, TUP	Y STREET, TURN LEFT INTO BOSHOFF RN RIGHT INTO R74, PROCEED AND TU FO N11, INTO LYELL STREET, TURN EIG	JRN RIGHT INTO R103,

		transport Department: Transport Province of KwaZulu-Natal	GAZETTE LGKZNG74-2018-JAN REGION: ALL
12.26	30.WASB	ANK TO LADYSMITH / ILLING ROAD TAXI RANK.	
	INBOUND).	
	TURN LEI MATIWAN N11, END TURN LEI	PPROVED TAXI RANK IN WASBANK, TURN LEFT INTO P33 ROAD FT INTO NEWCASTLE N11, LOAD AND OFF LOAD PASSENGERS NE STATION TURN OFF, LOAD AND OFF LOAD PASSENGERS, F DAKANE TURN OFF, LOAD AND OFF LOAD PASSENGERS, TURN FT INTO CRAWSHAW ROAD, INTO LYELL STREET, TURN LEFT TE OK'S AND BACK TO ILLING ROAD TAXI RANK.	S AT APPROVED AREAS, INTO PROCEED BY NEWCASTLE ROAD I RIGHT INTO ALFRED STREET,
	ОИТВОИ	ND.	
	TURN RIC ROAD IN LOAD AN	LING ROAD TAXI RANK, TURN LEFT INTO ILLING ROAD TURN R GHT INTO NEWCASTLE ROAD N11 OR FROM ILLING ROAD TAX TO THOMPSON ROAD, TURN RIGHT INTO NEWCASTLE ROAD, I ID OFF LOAD PASSENGERS ALONG R602 ROAD, TURN RIGHT I SBANK TAXI RANK.	I RANK TURN RIGHT INTO ILLING N11 TURN RIGHT INTO R602,
12.27	CREAMIN	NI TO LADYSMITH / ILLING ROAD TAXI RANK.	
	INBOUND	D.	
	ROAD N1 PASSENC	REAMINI TAXI RANK IN D45 LEFT IN LEFT INTO NEWCASTLE N1 11, TURN LEFT INTO THOMPSON ROAD, INTO ILLING ROAD, LO GERS, TURN LEFT INTO CRAWSHAW ROAD, INTO LYELL STREE TAXI RANK OPPOSITE OK BAZAARS AND BACK TO ILLING ROA	AD AND OFF LOAD ET, TURN LEFT INTO LYELL
	OUTBOUI	ND.	
	PROCEEI TAXI RAN	LING ROAD TAXI RANK, TURN LEFT INTO ILLING ROAD, TURN F D BY ALFRED STREET, TURN RIGHT INTO NEWCASTLE ROAD, IK, TURN RIGHT INTO ILLING ROAD, INTO THOMPSON ROAD, T 1, PROCEED AND TURN LEFT INTO D45, PROCEED INTO CREA	N11 OR FROM ILLING ROAD URN RIGHT INTO NEWCASTLE
12.28	LYELL ST	TREET TO PROVINCIAL HOSPITAL.	
	INBOUND).	
	TURN RIC LEFT INT PORT RO	YELL STREET TAXI RANK, TURN LEFT INTO QUEEN STREET, TU GHT INTO PORT ROAD, OR FROM LYELL STREET, TURN LEFT I O QUEEN STREET, TURN LEFT INTO LYELL STREET, TURN RIG DAD, TURN LEFT INTO CARBINEER ROAD, TURN RIGHT INTO M. CIAL HOSPITAL TAXI RANK.	NTO QUEEN STREET, TURN
	OR		
		ORT ROAD INTO HARRISMITH ROAD, TURN LEFT INTO HOSPITA M ROAD, RIGHT INTO PROVINCIAL HOSPITAL TAXI RANK.	AL ROAD TURN LEFT INTO
	ОИТВОИ	ND.	
	CARBINE MALCOLN STREET,	ROVINCIAL HOSPITAL TAXI RANK, TURN LEFT INTO MALCOLM F ER ROAD, INTO PORT ROAD, OR PROVINCIAL HOSPITAL TAXI M ROAD, INTO HOSPITAL ROAD, TURN RIGHT INTO HARRISMIT TURN LEFT INTO LYELL STREET, TURN RIGHT INTO LYELL ST	RANK, TURN LEFT INTO H INTO PORT ROAD INTO KING REET TAXI RANK IN LADYSMITH.
12.29	-	IPRIVER TAXI RANK TO POINTS WITHIN THE PROVINCE OF KW UP OR SETTING DOWN OF PASSENGERS EN ROUTE.	VAZULU-NATAL ONLY. NO

		transport	GAZETTE
		Department: Transport	LGKZNG74-2018-JAN REGION: ALL
A SIGIN	SAUR	Province of KwaZulu-Natal	REGION. ALL
12.30		ONS/RESTRICTIONS	
		GERS MAY BE PICKED UP AND/OR SET DOWN ONLY AT DESIGNATED HICH SHALL EXCLUDE BUS STOPS.	TAXI RANK OR TAXI
	MAY BE F	NBOUND TRIP TO DURBAN, NEWCASTLE, DUNDEE, COLENSO, GREY PICKED UP ENROUTE FROM LEAVING THE MAGISTERIAL OF KLIPRIVI TION RANK.	
		RETURN TRIP TO KKLIPRIVER, NO PASSENGERS MAY BE SET DOWN RIAL DISTRICT OF KLIPRIVER.	UNTIL REACHING THE
		R RANKING ON PRIVATE PROPERTY IS NOT PERMITTED WITHOUT P RD, A COPY OF WHICH MUST BE SUPPLIED TO THE BOARD BEFORE I	
	AS CONT PASSENC	T HAVING ENTERED INTO AN AGREEMENT WITH OTHER OPERATORS 'EMPLATED BY SECTION 88 (2) (B) OF ACT 22 OF 2000, THE PICKING U GERS ON SUCH ROUTE IS NOT PERMITTED. A COPY OF SUCH AGREE D TO THE BOARD.	JP OR SETTING DOWN OF
	IN THE DI	S, WHETHER ON -STREET OR OFF-STREET, ONLY THE TAXIS THAT C EMARCATED AREA MAY OCCUPY THE RANK, EXCESS VEHICLES MU TED HOLDING AREAS.	
		RMITS OR LETTERS OF AUTHORITY MUST BE PRODUCED IN RESPEC AL ARREARS, IN PARTICULAR MAJOR TOWNS AND CITIES.	CT OF ALL RANKS IN
	HAS BEE SHOULD DUE TO I THE BOA	DCATION OF ANY ROUTE OR PORTION OF A ROUTE IS SUBJECT TO T N APPROVED AND ALLOCATED IN GOOD FAITH AND THAT SUCH ROU IT TRANSPIRE THAT THE ROUTE OR PORTION THEREOF WILL, OR HA T HAVING BEEN APPROVED BASED ON INCORRECT OR FALSE INFOF RD OR AS A RESULT OF AN ERROR. IN SUCH INSTANCE THE OPERA ED TO THE BOARD FOR CORRECTION.	JTE WILL BE INVALID AS CAUSED CONFLICT RMATION SUPPLIED TO
	THE VEH	ICLE MUST BE COVERED BY MOTOR VEHICLE INSURANCE AS WELL ICE.	AS PERSONAL LIABILITY
12.31	ST.CHAD	S TO LADYSMITH/LYELL STREET TAXI RANK	
	DANSKRA ALONG N ROAD LO STREET	D: CHADS BUS TERMINUS,ALONG ST.CHADS ROAD TURN LEFT INTO H AAL LOAD AND OFFLOAD ALONG HELPMEKAAR ROAD TURN LEFT IN IEWCASTLE ROAD TURN LEFT INTO THOMPSON ROAD,ALONG THOM DAD AND OFFLOAD,ALONG ILLING ROAD TURN RIGHT INTO ALFRED S TURN LEFT INTO CRAWSHAW ROAD INTO LYELL STREET ALONG LYE FLL STREET TAXI RANK.	TO NEWCASTLE ROAD
	RIGHT IN ROAD,AL	ND: 'ELL STREET TAXI RANK,TURN LEFT INTO QUEEN STREET ALONG QU TO LYELL STREET,ALONG LYELL STREET INTO CRAWSHAW ROAD IN ONG NEWCASTLE ROAD TURN RIGHT INTO HELPMEKAAR ROAD ALC GHT INTO ST.CHADS ROAD OFFLOAD AND LOAD INTO ST.CHADS BUS	NTO NEWCASTLE

	transport Department: Transport Province of KwaZulu-Natal	GAZETTE LGKZNG74-2018-JAN REGION: ALL
12.32	35. EZAKHENI TO LADYSMITH/LYELL STREET TAXI RANK ROUTE ONE A INBOUND: FROM EZAKHENI TAXI RANK AT SHAKA STREET,ALONG SHAKA S LOAD AND OFFLOAD,ALONG P325 TURN LEFT INTO HELPMEKAAR ROAD LOAI DANSKRAAL LOAD AND OFFLOAD,ALONG HELPMEKAAR ROAD TURN LEFT INT ROAD,TURN LEFT INTO THOMPSON ROAD INTO ILLING ROAD LOAD AND OFFI ROAD TURN RIGHT INTO ALFRED STREET TURN LEFT INTO CRAWSHAW ROA STREET,TURNRIGHT INTO LYELL STREET TAXI RANK.OR PROCEED ALONG AI LEFT INTO MURCHISON STREET OFFLOAD ALONG MURCHISON TURN LEFT IN LEFT INTO LYELL STREET AND TURN RIGHT INTO LYELL STREET TAXI RANK.	D AND OFFLOAD INTO TO NEWCASTLE LOAD ALONG ILLING D INTO LYEEL LFRED STREET,TURN
	B. OUTBOUND: FROM LYELL STREET TAXI RANK TURN LEFT INTO QUEEN STI LYELL STREET ALONG LYEEL STREET INTO CRASHSHAW ROAD ALONG CRAV NEWCASTLE ROAD ALONG NEWCASTLE ROAD TURN RIGHT INTO HELPMEKA HELPMEKAAR ROAD TURN RIGHT INTO P323 ROAD ALONG P325 ROAD TURN STREET IN EZAKHENI TAXI RANK	WSHAW ROAD INTO AR ROAD ALONG
	.ROUTE TWO A. INBOUND : FROM EZAKHENI D SECTION BUS TERMINUS STIMELA ROAD AL TURN LEFT INTO P333 TURN LEFT INTO EZAKHENI INDUSTRIAL AREA(PIETER	
	B. OUTBOUND:USE THE SAME ROUTE AS PER FORWARD ROUTE.	
12.33	QINISA TO LADYSMITH/LYELL STREET TAXI RANK.	
	INBOUND.	
	FROM QINISA TAXI RANK ,ALONG QINISA ROAD INTO PIETERS INDUSTRIAL AF OFFLOAD PASSENGERS AND PROCEED ALONG QINISA ROAD TURN RIGHT IN ALONG PIETERS ROAD TURN LEFT INTO HELPMEKAAR ROAD,ALONG HELPME INTO NEWCASTLE N11 ALONG NEWCASTLE ROAD N11 TURN LEFT INTO THOM ROAD OFFLOAD ALONG ILLING ROAD TURN RIGHT INTO ALFRED STREET ALC TURN LEFT INTO CRAWSHAW ROAD ALONG CRAWSHAW ROAD INTO LYELL S STREET TURN LEFT INTO LYELL STREET TAXI RANK.	ITO PIETERS ROAD EKAAR ROAD TURN LEFT MPSON ROAD INTO ILLING DNG ALFRED STREET
	OR	
	FROM ALFRED STREET TURN LEFT INTO MURCHISON STREET ALONG MURCH LEFT INTO KING STREET,ALONG KING STREET TURN LEFT INTO LYELL STREET TURN RIGHT INTO LYELL STREET TAXI RANK.	
	OUTBOUND.	
	FROM LYELL STREET TAXI RANK TURN LEFT INTO QUEEN STREET ALONG QU RIGHT INTO LYELL STREET INTO CRAWSHAW ROAD ALONG CRAWSHAW ROA ROAD N11 ALONG NEWCASTLE N11 TURN RIGHT INTO HELPMEKAAR ROAD A ROAD TURN RIGHT INTO PIETERS ROAD ALONG PIETERS ROAD TURN LEFT II QINISA ROAD INTO QINISA TAXI RANK.	AD INTO NEWCASTLE LONG HELPMEKAAR
12.34	WESELNEK TO LADYSMITH/ILLING ROAD TAXI RANK.	
	INBOUND	
	FROM WESELSNEK STATION TAXI RANK WESELSNEK ROAD TURN LEFT INTO INTO NEWCASTLE ROAD N11 TURN LEFT INTO THOMPSON ROAD INTO ILLING ILLING ROAD TAXI RANK.	
	OUTBOUND.	
	FROM ILLING ROAD TAXI RANK TURN RIGHT INTO ILLING ROAD INTO THOMPS INTO NEWCASTLE ROAD N11 TURN RIGHT INTO R602 ROAD TURN RIGHT INTO INTO WESSELS STATION TAXI RANK.	

	transport Department: Transport Province of KwaZulu-Natal	GAZETTE LGKZNG74-2018-JAN REGION: ALL
12.35	LADYSMITH TO ESTCOURT.	
	INBOUND.	
	FROM LYELL STREET TAXI RANK, TURN LEFT INTO QUEEN STREET, TURN TURN LEFT INTO R103, PROCEED R103 INTO HARDING STREET, TURN LEF RANK.	
	OUTBOUND.	
	FROM ESTCOURT TAXI RANK, TURN LEFT INTO ALEXANDRA STREET, TUR STREET, INTO R103, PROCEED ALONG R103, TURN LEFT INTO N11, INTO L STREET, AND TURN RIGHT INTO LYELL STREET.	
12.36	LADYSMITH/LYELL STREET TO GREEN POINT.	
	INBOUND.	
	FROM LYELL STREET TAXI RANK TURN LEFT INTO QUEEN STREET TURN L ALONG LYELL STREET TURN LEFT INTO N11 TURN RIGHT INTO R616 PROC RIGHT INTO GELUKSBURG ROAD TURN LEFT INTO D 282 PROCEED ALONG	CEED ALONG R616 TURN
	OUTBOUND.	
	FROM GREEN POINT TAXI RANK INTO D282 TURN RIGHT INTO GELUKSBUF R616 PROCEED AND TURN LEFT INTO R103 TURN LEFT INTO N11 ALONG N TURN RIGHT INTO LYELL STREET TAXI RANK.	
12.37	STEADVILLE TO LADYSMITH / LYELL STREET TAXI RANK	
	INBOUND.	
	FROM STEADVILLE TAXI RANK AT MADIBA STREET, JOIN CEMETRY ROAD, OFF AND LOAD PASSENGERS, TURN RIGHT TO ALFRED STREET, TURN LEFT TO LYELL STREET TAXI RANK.	TURN LEFT TO ILIING ROAD, FT TO CRAWSHAW ROAD,
	OUTBOUND.	
	FROM LYELL STREET TAXI RANK, TURN LEFT TO QUEEN STREET, TURN R JOIN CRAWSHAW ROAD, TURN RIGHT TO ALFRED STREET, TURN LEFT TO AND LOAD PASSENGERS, TURN RIGHT TO CEMETERY ROAD, JOIN MADIB/ RANK.	ILLING ROAD, OFF LOAD
12.38	FROM STEADVILLE TAXI RANK, JOIN MADIBA ROAD, TURN LEFT TO TSAKA PIETERS ROAD, AND PROCEED TO PIETERS INDUSTRIAL AREA, RETURN L	

		transport Department: Transport Province of KwaZulu-Natal	GAZETTE LGKZNG74-2018-JAN REGION: ALL
12.39	HOBSLAN	ND TO LADYSMITH / LYELL STREET TAXI RANK.	
	INBOUND).	
	ALONG D OFF, LOA D343 ROA ALONG D ALONG, T	PROVED TAXI RANK D 343 ROAD, ALONG D343 ROAD, LOAD AND OF 343 ROAD, EMHLANGANYELWA, TURN OFF, LOAD AND OFF LOAD D3 D AND OFF LOAD ALONG D343 ROAD KWA-MANZINI TURN OFF, LOAD AD INTO HYDEPARK ROAD, OFF LOAD ONLY, ALONG HYDE PARK INT IAMOND ROADS, OFF LOAD ONLY, ALONG DIAMOND ROAD, TURN LE URN RIGHT INTO MURCHISON STREET, TURN LEFT INTO ALEXANDE DRA STREET TURN RIGHT INTO LYELL STREET AND TURN LEFT INTO	343 ROAD NGOJE, TURN D AND OFF LOAD ALONG O DIAMOND ROAD, EFT INTO EGERTON ROAD ER STREET, ALONG
	OUTBOUI	ND.	
	STREET, STREET, ROAD, IN NGOJE, L	ELL STREET TAXI RANK OPPOSITE OK TURN RIGHT INTO LYELL STF INTO CRAWSHAW ROAD, TURN LEFT INTO ALBERT STREET, TURN F TURN LEFT INTO EGERTON ROAD, TURN RIGHT INTO DIAMOND ROA TO D343 ROAD, KWA-MANZINI TURN OFF, LOAD AND OFFLOAD ALON OAD AND OFFLOAD D343, TURN OFF EMHLANGANYELWA SCHOOL, AD INTO APPROVED TAXI RANK AT HOBSLAND.	RIGHT INTO MURCHISON AD, INTO HYDE PARK NG D343 ROAD, TURN OFF
12.40	PROCEEL DRIEFON ROAD AN ALFRED S MURCHIN TURN RIG	PROVED TAXI RANK AT BURFORD - ESIDAKENI, TURN LEFT OR RIGH D ALONG D287 INTO SGODIPHOLA, LOAD AND OFFLOAD ALONG D28 TEIN ROAD AND TURN RIGHT INTO NEWCASTLE ROAD N11.TURN LE ID PROCEED WITH THOMPSON ROAD INTO ILLING ROAD, OFFLOAD, STREET ALONG SALLFRED STREET AND TURN LEFT INTO MURCHISH ISON OFFLOAD AND TURN LEFT INTO KING STREET AND TURN LEFT GHT INTO LYELL STREET TAXI RANK AND RETURN TO ILLING ROAD. TIVE: FRED STREET TURN LEFT INTO CRAWSHAW ROAD INTO CRAWSHAN	7 AND TURN RIGHT INTO EFT INTO THOMPSON TURN RIGHT INTO ON STREET ALONG I INTO LYELL STREET AND
		ALONG LYELL STREET TURN LEFT INTO LYELL STREET TAXI RANK, A	
12.41	MODDEL	KLOOF TO LADYSMITH.	
	INBOUND).	
	RIGHT IN FOURTH STREET A INTO KOM ALONG N	AITHILL TAXI RANK TURN LEFT INTO HELPMEKAAR ROAD AND LEFT TO FIRST AVENUE, RIGHT INTO SIXTH STREET, RIGHT INTO THIRD A STREET, RIGHT INTO SECOND AVENUE, LEFT INTO AQUARUIS ROAL AND JOIN MULLER STREET, RIGHT INTO METFORD ROAD, LEFT INTO MMANDO ROAD, RIGHT INTO RIDDEL ROAD, RIGHT INTO NEWCASTLI EWCASTLE ROAD N11 TURN LEFT INTO THOMPSON ROAD INTO ILLI D TURN RIGHT INTO ALFRED STREET, LEFT INTO CRAWSHAW ROAD IK.	VENUE, LEFT INTO D, LEFT INTO FIRST D LONGTON ROAD, LEFT E ROAD N11 PROCEED NG ROAD, OFFLOAD AND
	ALTERNA	TIVELY.	
		FRED STREET TURN LEFT INTO MURCHISON STREET, TURN LEFT IN O LYELL STREET TAXI RANK.	ITO KING STREET, TURN
	OUTBOUI	ND.	
	INTO CRA ROAD AN AVENUE, AQUARIU ROAD TU RIDDEL R	ELL STREET TAXI RANK TURN LEFT INTO QUEEN STREET TURN RIG AWSHAW ROAD INTO NEWCASTLE ROAD N11 PROCEED AND TURN F ID TURN LEFT INTO FIRST AVENUE TURN RIGHT INTO SIXTH STREET TURN LEFT INTO FOURTH STREET, TURN RIGHT INTO SECOND AVE IS ROAD, TURN LEFT INTO FIRST AVENUE, JOIN MULLER STREET, RI RN LEFT INTO LONGTON AVENUE, TURN LEFT INTO KOMMANDO RC ROAD, TURN RIGHT INTO NEWCASTLE ROAD, LEFT INTO HELPMEKAA TAXI RANK.	RIGHT INTO HELPMEKAAR I TURN LEFT INTO THIRD ENUE, TURN LEFT INTO GHT INTO METFORD DAD TURN RIGHT INTO

	transport Department: Transport Province of KwaZulu-Natal	GAZETTE LGKZNG74-2018-JAN REGION: ALL
12.42	INBOUND: FROM KIRKINTULOCK TAXI RANK, ALONG KIRKINTULOCK ROA PASSENGERS, TURN RIGHT INTO WATERSMEET ROAD, VIA PEACETOWN PASSENGERS, WATERSMEET ROAD, TURN LEFT INTO R103, HARRISMITH TURN LEFT INTO PORT ROAD, ALONG PORT ROAD, TURN LEFT INTO KEA ALEXANDRA STREET, TURN RIGHT INTO LYELL STREET, TURN LEFT INTO OR FROM PORT ROAD INTO KING STREET, TURN LEFT INTO LYELL STREE RIGHT INTO LYELL STREET TAXI RANK.	, LOAD AND OFF LOAD I ROAD, ALONG R103 ROAD, TE STREET, PROCEED INTO D LYELL STREET TAXI RANK
	OUTBOUND: FROM LYELL TAXI RANK, TURN LEFT INTO QUEEN STREET, T STREET, ALONG LYELL STREET, TURN RIGHT INTO KING STREET, ALONG ROAD OR FROM LYELL STREET TAXI RANK, TURN LEFT QUEEN STREET, STREET, TURN RIGHT INTO PORT ROAD, TURN RIGHT INTO R103 HARRIS INTO WATERSMEET ROAD INTO PEACETOWN, OFF LOAD AND LOAD PASS WATERSMEET ROAD, TURN LEFT INTO KIRKINTULOCK ROAD, ALONG KIR KIRKINTULOCK TAXI RANK.	G KING STREET, INTO PORT TURN LEFT INTO KEATE MITH ROAD, TURN RIGHT SENGERS, PROCEED ALONG
12.43	KLEINFONTEIN TO LADYSMITH / LYELL STREET TAXI RANK INBOUND FROM EMBONDWENE KLEINFONTEIN TAXI RANK PROCEED TO EMADONO PROCEED TO RIERSIDE OFFLOAD AND LOAD AND PROCEED INTO INKUTI INTO DEBEERS PASS, TURN INTO BESTERS ROAD AND TURN LEFT INTO PROCEED INTO PORT ROAD, TURN LEFT INTO KEATE STREET INTO ALEX INTO LYELL STREET TAXI RANK. ALTERNATIVLEY, FROM PORT ROAD INTO KING STREET, TURN LEFT INTO RIGHT INTO LYELLE STREET TAXI RANK. OUTBOUND	HU ROAD AND TURN LEFT HARRISMITH ROAD R103 AND XANDRA STREET TURN RIGHT
	FROM LYELL STREET TAXI RANK TURN LEFT INTO QUEEN STREET, TURN AND TURN RIGHT INTO PORT ROAD. ALTERNATIVELY, FROM LYLLE STREET TAXI RANK TURN LEFT INTO QUEI LYELL STREET, TURN RIGHT INTO KING STREET, TURN ITO KING STREET HARRISMITH ROAD R103. PROCEED WITH HARRISMITH ROAD R103 AND INTO DEBEERS PASS, PROCEED AND TURN RIGHT INTO INKUTHU ROAD OFF, OFFLOAD AND LOAD AND PROCEED TO EMADONGWENI, OFFLOAD A EMBONDWANE KLEINFONTEIN TAXI RANK.	EN STREET AND LEFT INTO THEN PORT ROAD AND INTO TURN INTO BESTER ROAD, THEN INTO RIVERSIDE TURN
12.44	FROM NYONI TAXI RANK TO POINT WITHIN THE PROVINCE OF KZN ONLY. DOWN OF PASSENGERS EN ROUTE.	NO PICKING UP OR SETTING
12.45	WASBANK TO LADYSMITH / ILLING ROAD TAXI RANK A	
	INBOUND FROM WASBANK TAXI RANK TURN LEFT INTO P33 ROAD TURN LEFT INTO NEWCASTLE N11 LOAD AND OFFLOAD INTO MATIWANE STATIO OFFLOAD PROCEED BY NEWCASTLE ROAD N11, ENDAKANE TURN OFF LO LEFT INTO THOMPSON ROAD INT ILLING ROAD LOAD AND OFFLOAD TURN STREET TURN LEFT INTO CRAWSHAW ROAD INTO LYELL STREET TURN L TAXI RANK OPPOSITE OK'S AND BACK TO ILLING ROAD TAXI RANK. B	ON TURN OFF LOAD AND OAD AND OFFLOAD TURN N RIGHT INTO ALFREAD
	OUTBOUND FROM ILLING ROAD TAXI RANK TURN LEFT INTO ILLING ROAI STREET TURN RIGHT INTO NEWCASTLE ROAD N11 OR FROM ILLING ROA INTO ILLING ROAD INTO THOMPSON ROAD TURN RIGHT INTO NEWCASTL INTO R602 LOAD AND OFFLOAD ALONG R602 ROAD TURN RIGHT INTO P3 WASBANK TAXI RANK.	D TAXI RANK TURN RIGHT E ROAD N11 TURN RIGHT
12.46	CHARTER SERVICE FROM KLIPRIVER TAXI RANK TO POINTS WITHIN THE PICKING UP OR SETTING DOWN OF PASSENGERS EN ROUTE.	PROVINCE OF KZN ONLY. NO

IS THE AFTERNOON DROP-OFF POINT.

transport GAZETTE Department: LGKZNG74-2018-JAN Transport **REGION: ALL** Province of KwaZulu-Natal 12.47 SCHOLARS AND THEIR PERSONAL EFFECTS: TIME 05:30 OLDER CHILDREN STARTING POINT- 554 GUMTREE STREET FROM 1 GUMTREE STREET TURN LEFT INTO PHILI STREET THEN RIGHT INTO MKHIZE ROAD, RIGHT INTO NAZARETH DRIVE AND PICK UP THREE CHILDREN AT L-5 NAZARETH DRIVE. PRECEDE TO 44 NAZARETH DRIVE AND PICKUP TWO CHILDREN. TURN BACK ONTO NAZARETH DRIVE THEN RIGHT INTO MKHIZA ROAD THEN LEFT INTO HLONGWA STREET THEN RIGHT INTO ZIQUBU ROAD AND PICKUP 3 CHILDREN AT 6 ZIQUBU ROAD. PROCEED TO L7 ZIQUBU ROAD AND PICK UP TWO CHILDREN UP TWO MORE CHILDREN AT 24 ZIQUBU. TAKE RIGHT BACK O3 CHILDREN. TURN LEFT INTO HLONGWA ROAD PICK UP TWO CHILDREN AT 32 HLONGWA STREET. THEN LEFT INTO WILSON DRIVE, LEFT INTO MARIST ROAD ACROSS CAVERSHAM ROAD ONTO 5TH AVENUE. THEN RIGHT INTO MAJUBA STREET AND LEFT INTO 4TH AVENUE THEN LEFT INTO MARIANHILL ROAD ACROSS HENRY PENNINGTON ROAD INTO ALEXANDER STREET THEN LEFT INTO TRAFFORD ROAD. RIGHT INTO MOTILE ROAD THEN STRAIGHT TO MOTALA HEIGHTS SCHOOL AND DROP-OFF. TRIP 2: YOUNGER CHILDREN TIME 07:10 AFTER DROP-OFF TAKE LEFT INTO TRAFFORD ROAD THEN RIGHT INTO ALEXANDER ROAD ACROSS HENRY PENNINGTON ROAD ONTO MARIANHILL ROAD, TAKE RIGHT ONTO 4TH AVENUE, LEFT ONTO MAJUBA STREET THEN RIGHT INTO 5TH AVENUE ACROSS COVERSHAM ROAD INTO MARITZ ROAD, RIGHT INTO WILSON DRIVE. RIGHT INTO HLONGWA STREET PICKUP TWO CHILDREN AT 12 HLONGWA STREET. THEN LEFT INTO ZIQUBU ROAD PICKUP 4 CHILDREN AT 31 ZIQUBU ROAD THEN ONTO 7 ZIQUBU ROAD AND PICKUP A FURTHER 3 CHILDREN. TURN LEFT INTO HLONGWA THEN LEFT INTO MKHIZE ROAD. RIGHT INTO SAMA ROAD AND PICKUP ONE CHILD AT 2 SAMA ROAD AND THEN AGAIN AT 7 SAMA ROAD PICKUP 2 CHILDREN. TURN BACK AND LEFT INTO MKHIZE ROAD LEFT INTO NAZARETH DRIVE THEN LEFT AGAIN INTO DLAMINI ROAD AND PICKUP 2 CHILDREN AT 44 DLAMINI ROAD. THEN TURN LEFT INTO NAZARETH DRIVE THEN LEFT INTO MKHIZE ROAD THEN WILSON DRIVE, LEFT INTO MARITZ ROAD ACROSS COVERSHARM ROAD ONTO 5TH AVENUE. RIGHT INTO MAJUBA ROAD HENRY PENNINGTON . ORD, LEFT INTO TRAFFORD ROAD AND RIGHT INTO MOTALA ROAD AND STRAIGHT TO MOTALA HEIGHTS AND DROP OFF. THE AFTERNOON TRIP IS THE SAME AS THE MORNING TRIPS EXCEPT THAT MORNING PICKUP POINT

	transport Department: Transport Province of KwaZulu-Natal		GAZETTE LGKZNG74-2018-JAN REGION: ALL
1)	Application Number: APP0096103	2)	Gazette Number: LGKZNG74-2018-JAN
	Applicant: DB QWABE ID NO. 5607115735083 Association: MASIBAMBISANE TAXI OWNERS ASSOCIATION	4)	Applicant Address: PO BOX 244 MKUZE KWAZULU-NATAL 3969
	Existing Licence Holder: NOT APPLICABLE ID NO. NOT APPLICABLE	6)	Existing Licence Holder Address: NOT APPLICABLE
7)	Type of application: NEW OPERATING LICENCE	8)	Operating Licence Number: NOTAVAILABLE
9)	Vehicle Type: MINIBUS	10)	1 X 13 (SEATED) + 0 (STANDING)
11)	Region: UMKHANYAKUDE		
12.1	FROM MKUZE TAXI RANK TO ULUNDI TURN LEFT T RIGHT TO KINGFISHER CROSS N2 TO R618 TURN F RETURN TO THE SAME ROUTE.		
12.2	FROM MKUZE TAXI RANK TO HLABISA TAXI RANK T AVE TURN RIGHT TO KINGFISHER ROAD TURN LEF TURN LEFT TO P235/2 TURN RIGHT TO HLABISA TA SAME ROUTE.	т то і	N2 TURN RIGHT TO P450 TURN LEFT TO P470
12.3	NDUMO TAXI RANK TO JOHANNESBURG.		
	TURN LEFT TO P443, TURN RIGHT TO D 1841 MAN BHAMBANANA, TURN RIGHT P522 TO JOZINI NKON TURN RIGHT TO R23, TURN RIGHT TO R23, TURN L BETHAL, TRICHARD, KINROSE DEVON SPRINGS, TL LEFT TO VOORTREKKER TO BENONI RANK, TURN I OR N17 TO GERMANY TAXI RANK, TURN TO LEFT F LEFT RISSIK AND TURN RIGHT TO DEVILLIERS TO TURN LEFT TO WOLMARANE TURN LEFT TO HARR RETURN.	KONI, EFT TO JRN RI LEFT T PLANT PARK ISON T	TURN RIGHT TO N2 PONGOLA, PIET EMELO O MURRAY STREET, R29 TO IGHT R51, PAUL KRUGER HOOFWEG, TURN TO R21 TO BOKSBURG TURN RIGHT TO R29, ATION STREET M2 TO JOHANNESBURG, TURN CITY AND RETURN,OR TURN TO JOE SLOVO TURN LEFT TO DEVILLIERS TO PARK CITY AND
12.4	FROM MKUZE TAXI RANK, TURN LEFT KLEBE ROAD KINGFISHER, TURN RIGHT STRAIGHT TO PONGOL/ LEFT MURRAY STREET R29 TO BETHAL, TRICHARD HOUFWEG TURN LEFT TO VOORTREKKER, TO BEN GERMISTON TAXI RANK AND RETURN ON THE SAM	A, PIET), KINF NONI R	T RETIEF, ERMELO TÚRN RIGHT R23, TURN ROSS, LEANDRA R51 PAUL KRUGER,
12.5	FROM MKUZE TAXI RANK TO MASHAVANE TURN LE TURN RIGHT TO KINGFISHER TURN RIGHT TO N2 T TO P443 TURN RIGHT D 1842 PICK AND DROP AND	URN F	RIGHT TO P522 TURN LEFT TO P522 TURN LEFT
12.6	FROM MKUZE TAXI RANK TURN RIGHT EAGLE ROA MTHUNZINI, GINGINDLOVU, STANGER, UMHLALI, S EDGECOMBE, AVOCA TO DURBAN AND RETURN		
12.7	FROM MKUZE TAXI RANK INTO P2-8 TURN RIGHT P MBAZWANE AND RETURN BACK PICK AND DROP C		
12.8	FROM MKUZE TAXI RANK TO BIVA TURN LEFT KLEI KINGFISHER TURN RIGHT N2 TURN RIGHT P522 TU STRAIGHT TO BIVA PICK & DROP AND RETURN ON	IRN P5	522 TURN P449 TURN LEFT D9 TURN RIGHT D21
12.9	TURN RIGHT TO KINGFISHER, TURN RIGHT N2, TUP RETURN ON THE SAME ROUTE.	RN RIG	GHT TO GOLELA PICK AND DROP OFF AND
12.10	0 FROM MKUZE TAXI RANK, TURN LEFT KLEBE ROAL KINGFISHER TURN RIGHT, N2 TURN RIGHT P522, T THE SAME ROUTE.		
12.1 [,]	1 FROM MKUZE TAXI RANK, TURN LEFT KLEBE ROAD TO P2-8, TURN RIGHT TO P23 TURN RIGHT TO P444 MABIBI PICK AND DROP AND RETURN ON THE SAM	4 TURI	N LEFT TO R22 TURN RIGHT TO D1850 TO



transport

Department:

Transport

GAZETTE LGKZNG74-2018-JAN

REGION: ALL Province of KwaZulu-Natal 12.12 FROM MKUZE TAXI RANK TO EBUHLENI TURN LEFT KLEBE ROAD TURN RIGHT EAGLEAVE TURN RIGHT KINGFISHER CROSS N2 TO R618 TURN LEFT D180 TURN RIGHT TOD240 TURN RIGHT D1812 PICK AND DROP AND RETURN ON THE SAME ROUTE. 12.13 FROM MKUZE TAXI RANK, TURN LEFT KLEBE ROAD, TURN RIGHT EAGLE AVE, TURN LEFT KINGFISHER, TURN LEFT P2-8 TURN TO P236, TURN RIGHT TO P444, TURN LEFT D1882, PICK AND DROP AND RETURN ON THE SAME ROUTE. 12.14 FROM MKUZE TAXI RANK TO EMKHONJENI, TURN LEFT KLEBE ROAD, TURN RIGHT EAGLE AVE, TURN RIGHT KINGFISHER, TURN RIGHT N2, TURN RIGHT P522, TURN RIGHT P449, 7KM PICK AND DROP AND RETURN ON THE SAME ROUTE. FROM MKUZE TAXI RANK, TURN LEFT KLEBE ROAD, TURN RIGHT EAGLE AVE, TURN RIGHT KINGFISHER, TURN RIGHT N2 TURN RIGHT P522, TURN LEFT P443 TO BHAMBANANA, TURN RIGHT 12.15 P443D1842, PICK AND DROP AND RETURN ON THE SAME ROUTE. FROM MKUZE TAXI RANK TURN LEFT KLEBE ROAD, TURN RIGHT EAGLE AVE, TURN RIGHT 12.16 KINGFISHER, TURN LEFT N2 TURN, R22 TURN RIGHT D675, PICK AND DROP AND RETURN ON THE SAME ROUTE 12.17 FROM MKUZE TAXI RANK TO EKUHLEHLENI MKUZE N2, TURN RIGHT P522, BHAMBANANA TURN P443 TO D1841 TURN LEFT TO D1911, EKUHLEHLENI CLINIC AND PICK AND DROP OFF ON THE SAME ROUTES 12.18 FROM MKUZE TAXI RANK TO STANGER TURN LEFT KLEBE ROAD TURN RIGHT EAGLE AVE TURN RIGHT KINGFISHER TURN LEFT N2 TURN RIGHT R102 A EMPANGENI, MTUNZINI, GINGINDLOVU, MANDENI TO MANDENI TO STANGER TAXI RANK AND RETURN ON THE SAME ROUTE. FROM MKUZE TAXI RANK, TURN LEFT KLEBE ROAD, TURN EAGLE AVE, TURN RIGHT N2, TURN LEFT 12.19 R69. TURN LEFT R66.TURN RIGHT TO TAXI RANK AND RETURN ON THE SAME ROUTE. FROM MKUZE TAXI RANK TO MANGQUNGUBEZANA TURN LEFT KLEBE ROAD EAGLE AVE TURN LEFT 12.20 TO KINGFISHER ROAD TURN LEFT TO P/8 TURN LEFT TO D 1887 PICK AND DROP AND RETURN TO THE SAME ROUTE 12.21 FROM MKUZE TAXI RANK TAXI RANK, TURN LEFT KLEBE ROAD, TURN RIGHT EAGLE AVE, TURN RIGHT KINGFISHER, TURN RIGHT N2. JOIN N17 TURN RIGHT BETHAL R545 TURN LEFT N4 TURN RIGHT N1 TURN LEFT N4 TURNRIGHT R511 TURN R510 TURN RIGHT ELAND STREET, TURN LEFT TO VANDEEJJL, TURN RIGHT TO THABAZIMBI TAXI RANK AND RETURN ON THE SAME ROUTE FROM MKUZE TAXI TO PRETORIA TAXI RANK, TURN LEFT KLEBE ROAD, TURN RIGHT EAGLE AVE, TURN RIGHT KINGFISHER, TURN RIGHT N2 JOIN N17 R545, TURN LEFT N4 JOIN M2 TURN RIGHT VENDEN STREET, TURN RIGHT TURN RIGHT IN PRETORIA TAXI RANK AND RETURN ON THE SAME ROUTE. FROM MKUZE TAXI RANK TO NDONSA TURN LEFT TO KLEBE ROAD TURN RIGHT TO EAGLE AVE TURN 12.22 RIGHT TO KINGFISHER ROAD TURN RIGHT TO N2 TURN RIGHT TO P522 TURN RIGHT TO P449 PICK AND DROP AND RETURN TO THE SAE ROUTE FROM APPRPOVED TAXI RANK IN MKUZE, TURN LEFT KLEBE ROAD, TURN RIGHT EAGLE ROAD, TO 12.23 RIGHT TO KINGFISHER, TURN RIGHT N2, STRAIGHT TO PONGOLO, PIET-RETIEF, ERMELO TURN RIGHT TO R23, TURN LEFT TO R21, TURN RIGHT TO R11, TURN LEFT TO MURRAY STREET, R29 TO BETHAL, TURN LEFT TO R29, TRIOCHARD, KINROSE ALENDRA TURN LEFT TO R50, TURN RIGHT TO N17, TURN LEFT TO N3, TURN LEFT TO N12, TURN LEFT TO ANDERSON. FROM MKUZE TAXI RANK TO NONGOMA TURN LEFT TO KLEBE ROAD TURN RIGHT TO EAGLE AVE 12.24 TURN RIGHT TO KINGFISHER ROAD CROSS N2 R618 TURN RIGHT TO R66 TO NONGOMA PICK AND DROP AND RETURN TO THE SAME ROUTE. 12.25 FROM APPROVED TAXI RANK IN MKUZE TO WELKOM, TURN LEFT KLEBE ROAD, TURN EAGLE ROAD, TURN RIGHT TO R11, TURN LEFT TO MURRAY STREET R29, BETHAL TRICHARD KINROSS, ALENDRA, DEVON. SPRING N17 TURN LEFT TO N3, TURN LEFT TO N12 CARLTONVILLE, POTCHEFSTROOM TO WELKOM RANK AND RETURN. 12.26 FROM MKUZE TURN LEFT KELBE ROAD TURN RIGHT EAGLE ROAD TO RIGHT TO KINGFISH ROADTURN RIGHT N2 STRAIGHT TO PONGOLA, PIET RETIEF ERMELO, TURN RIGHT EAGLE ROAD TO RIGHT TO KINGFISHER TURN RIGHT TO R23 TURN LEFT TO R21.



transport
Department:



Transport Province of KwaZulu-Natal

REGION: ALL

12.27	FROM APPROVED TAXI RANK IN MKUZE TURN LEFT KLEBE ROAD TURN RIGHT EAGLE ROAD TURN RIGHT TO KINGFISHER TURN TO N2 STRAIGHT TO PONGOLA, PIET RETIEF, EMELO TURN RIGHT R23 TURN LEFT R21 TURN RIGHT R11 TURN LEFT MURRAY STREET R29 TO BETHAL, TURN LEFT R29 TRIOCHARD KINROS ALENDRA, AND SPRINGS N17 TURN RIGHT VYFDELAAN R29, TURN RIGHT R51 PAUL KRUGER HOOFWEG TURN, LEFT TO BENONI R29 TURN LEFT TO VOORTREKKER STRAIGHT TO BENONI TAXI RANK TURN, TO PIANTATION STREET M2, TURN LEFT TO RISSIK TURN RIGHT DIVILLERS TO PARK CITY IN JOHANNESBURG OR TURN LEFT JEOXLOVO, TURN LEFT TO WOLMARNE AND TURN LEFT HARRISION TO DEVILLERS TO PARK CITY IN JOHANNESBURG AND RETURN.
12.28	FROM MKUZE TAXI RANK TO MSELENI MKUZE P2-8 TURN RIGHT P236, TURN RIGHT P444 TO MSELENI D 1885 AND RETURN BACK PICK AND DROP ON THE SAME ROUTES.
12.29	FROM MKUZE TAXI RANK INTO P2-8 TURN RIGHT P236 TURN RIGHT P444 TURN RIGHT D820 TO KWAJOBE AND RETURN BACK AND DROP.
12.30	FROM MKUZE TAXI RANK TO GUJINI MKUZE P2-8 TURN RIGHT P236 TURN RIGHT A1138 GUJINI AND RETURN PICK AND DROP ON THE SAME ROUTES
12.31	FROM MKUZE TAXI RANK TO MHLEKAZI MKUZE P-2-8 TURN LEFT D1887 TO MHLEKAZI AND RETURN BACK TO THE SAME ROUTES PICK AND DROP
12.32	FROM MKUZE TAXI RANK TO VELAKUKHANYA MKUZEN2 TURN LEFT D 464 TURN RIGHT P2-8 TURN LEFT A1160 TURN RIGHT A1153 TO VELUKUKHANYA AND RETURN PICK AND DROP ON THE SAME ROUTES.
12.33	FROM MKUZE TAXI RANK TO TSHANENI P2-8 TURN LEFT A 1158 TSHANENI RETURN BACK PICK AND DROP ON THE SAME ROUTES.
12.34	FROM MKUZE TAXI RANK TO M AVELA STORE P2-8 TURN RIGHT P 236 TURN LEFT D1823 TO MAVEL AAND RETURN BACK PICK AND DROP ON THE SAME ROUTES
12.35	FROM MKUZE TAXI RANK TO PONGOLA MKUZE N2 TO PONGOLA TOWN AND RETURN BACK PICK ON THE SAME ROUTES.
12.36	FROM MKUZE TAXI RANK TO KWASIKHEMELE MKUZE N2 TURN RIGHT P522 TURN RIGHT P449 LEFT D9 TURN D1834 AND GO STRAIGHT TO KWASIKHEMELELE AND TURN PICK AND DROP TO MKUZE TAXI RANK SAME ROUTES.
12.37	FROM MKUZE TAXI RANK TO EKUHLEHLENI MKUZE N2 TURN RIGHT P522 BHAMBANANA TURN LEFT P443 TO D 1841 TURN LEFT TO D1911 EKUHLEHLENI CLINIC AND PICK AND DROP ON THE SAME ROUTES.
12.38	FROM MKUZE TO MANYISENI CLINIC MKUZE N2 TURN RIGHT BHAMBANANA TURN LEFT P443 TO D1841 TO MANYISENI CLINIC AND RETURN TO THE SAME ROUTES PICK AND DROP
12.39	FROM MKUZE TAXI RANK TO NDUMO TOWN MKUZE N2 RIGHT P522 BHAMBANANA TURN RIGHT P443 TURN LRFT P435 TO NDUMO AND RETURN BACK TO THE SAME ROUTES PICK AND DROP.
12.40	FROM MKUZE TAXI RANK TO HLUHLUWE MKUZE N2 TURN LEFT TO HLUHLUWE AND RETURN PICK AND DROP TO MKUZE TAXI RANK AND SAME ROUTES.
12.41	FROM MKUZE TAXI RANK TO MTUBATUBA MKUZE TAXI RANK EAGLE TO N2 TURN R102 TO MTUBATUBA AND RETURN PICK AND DROP TO MKUZE TAXI RANK AND SAME ROUTES.
12.42	FROM MKUZE TAXI RANK TO EMPANGENI MKUZE TAXI RANK EAGLE TO N2 R34 EMPANGENI STATION AND EMPANGENI TO NKWALINI P393 RETURN PICK AND DROP TO MKUZE TAXI RANK AND SAME ROUTES.
12.43	FROM MKUZE TAXI RANK TO KWANGWANASE, MKUZE N2 TURN RIGHT P522 BHAMBANANA TURN RIGHT TO KWANGWANASE AND RETURN BACK PICK AND DROP ON THE ROUTES.
12.44	FROM MKUZE TAXI RANK TO JOZINI MKUZE P2-8 TURN RIGHT P236 TURN LEFT P449 TURN LEFT P522 TO JOZINI TOWN RETURN BACK PICK AND DROP ON THE SAME ROUTES.
12.45	FROM MKUZE TAXI RANK TO INGWAVUMA MKUZE N2 TURN RIGHT P522 BHAMANANA TURN LEFT P443 TO INGWAVUMA AND RETURN BACK PICK AND DROP ON THE SAME ROUTES .MKUZE TO INGWAVUMA MKUZE N2 RIGHT P5232 TURN LEFT D850 P443 TO INGWAVUMA AND RETURN PICK AND DROP ON THE SAME ROUTES.
12.46	FROM MKUZE TAXI RANK TO INGWAVUMA MKUZE N2 TURN RIGHT P522 TURN LEFT D 850 TURN LEFT D1837 TO INGWAVUMA AND RETURN PICK AND DROP ON THE SAME ROUTES.

		transport Department: Transport Province of KwaZulu-Natal		GAZETTE LGKZNG74-2018-JAN REGION: ALL
1)	Application	Number: APP0096104	2)	Gazette Number: LGKZNG74-2018-JAN
3)	Applicant: T ID NO. 63022 Association:		4)	Applicant Address: P O BOX 683 IXOPO KWA-ZULU NATAL 3276
5)	Existing Lice ID NO. NOT	ence Holder: NOT APPLICABLE APPLICABLE	6)	Existing Licence Holder Address: NOT APPLICABLE
7)	Type of appl	ication: NEW OPERATING LICENCE	8)	Operating Licence Number: LKNKZN0127173
9)	Vehicle Type	e: MINIBUS	10)	1 X 13 (SEATED) + 0 (STANDING)
	Region: SISC			
12.1	ROUTE 1	: HIGHFLATS TO DURBAN		
	entering D			ark Rynie, left into N2 and proceed to Durban, o Moore Road and proceed to rank 100A in Sydney
				Donald Road, right into Gale Street and proceed
				o Moore Road, right into Warwick Avenue, left into Ibstantially along the same routes to Highflats.
12.2	From High Rank in R Road,Alex return alor	ichmond and return to R56 and proceed to Pie candra Road, left into Commercial Road, right i	terma into Lo et, righ	into R56 and proceed to Port Shepstone Road Taxi ritzburg, entering Pietermaritzburg along Richmond ngmarket Street, left into Old Market Taxi Rank and t into Loop Street, left into Commercial Road and on.
12.3		: HIGHFLATS TO IXOPO		
		nflats Taxi Rank into along R612 to Ixopo, left i Highflats Taxi Rank along the same route in the		ain street to the Ixopo Taxi Rank in main street and site direction.
12.4	From High		ed to U	mzinto Taxi rank and return along the same route.
12.5	From High route.	: HIGHFLATS TO HLOKOZI nflats Taxi Rank into R612, turn into and along	P73 to	o Hlokozi Taxi Rank and return along the same
12.6	ROUTE 6: HIGHFLATS TO ST FAITHS From Highflats Taxi Rank to St Faiths Taxi Rank along P68 and return.			



transport Department:

Department: Transport **Province of KwaZulu-Natal**

12.7	CONDITIONS: 1. Passengers may be picked up and / or set down only at designated taxi ranks or taxi stops, which exclude bus stops.
	2. On inbound trip to Durban, no passengers may be picked up en route from entering N2, until reaching 100A in Sydney road/Etna Lane.
	 On the return trip to Highflats, no passengers may be set down until reaching R612.
	 Entry or ranking on private property is not permitted without the written permission of the landlord, a copy of which must be supplied to the Board.
	5. Without having entered into an agreement with other operators on a common route as contemplated by section 88(2)(B)of Act 22 of 2000, the picking up or setting down of passengers on such route is not permitted. A copy of such agreement must be supplied to the Board.
	 Rank Permits issued by the respective municipalities must be obtained and produced in respect of all long distance destinations such as Durban and Pietermaritzburg.
	 At ranks, whether on street or off street, only taxi that can be accomodated in the dermacated area may occupy the rank. Excess vehicles must hold elsewhere.

GAZETTE

LGKZNG74-2018-JAN REGION: ALL

			transport Department: Transport Province of KwaZ				GAZETTE LGKZNG74-2018-JAN REGION: ALL
1) 3)	Ap ID	plicant: KA NO. 57101	85766085	05 DWNERS ASSOCIATION	2) 4)	Gazette Number: LG Applicant Address: P.O. BOX 16 INCHANGA KWAZULU-NATAL KWA-ZULU NATAL 3670	KZNG74-2018-JAN
5)			nce Holder: NOT A \PPLICABLE	PPLICABLE	6)	Existing Licence Hol NOT APPLICABLE	der Address:
7)	Ту	pe of appli	cation: NEW OPER	ATING LICENCE	8)	Operating Licence N	umber: LKNKZN0131367
9)		hicle Type			10)	1 X 14 (SEATED) + 0	(STANDING)
11) 12.1		gion: DUR	BAN WEST				
		CONDITI	ONS:				
			NGERS MAY BE PIO IICH SHALL EXCLU	CKED UP AND/OR SET E IDE BUS STOPS.	OWN	ONLY AT DESIGNATE	D TAXI RANK OR TAXI
	2. ON THE IN BOUND TRIP TO DURBAN, PINETOWN AND PIETERMARITZBURG NO PASSENGERS M BE PICKED UP EN ROUTE FROM ENTERINGTHE N3 OR M13, UNTIL REACHING THE DESTINATION T RANK.						
		3. ON THE OR M13	RETURN TRIP TO	FREDVILLE, NO PASSE	NGER	S MAY BE SET DOWN	I UNTIL LEAVING THE N3
				PRIVATE PROPERTY IS Y OF WHICH MUST BE S			WRITTEN PERMISSION
		ROUTE, A DOWN OF	S CONTEMPLATE	ED INTO AN AGREEME D BY SECTION 88(2)(B) (N SUCH ROUTE IS NOT F D.	DF AC	T 22 OF 2000, THE PIC	KING UP OR SETTING
		ACCOMO	DATED IN THE DEM	– STREET OR OFF – ST MARCATED AREA MAY (ED HOLDING AREAS.			AT CAN BE S VEHICLES MUST HOLD
		MUNICIPA		ERS OF AUTHORITY MU TICULAR MAJOR TOWNS URBAN.			
		HAS BEEN SHOULD I DUE TO IT THE BOAR	N APPROVED AND T TRANSPIRE THA THAVING BEEN AF RD OR AS A RESUI	ALLOCATED IN GOOD F T THE ROUTE OR PORT PROVED BASED ON IN	AITH / FION T CORRI	AND THAT SUCH ROU HEREOF WILL, OR HA ECT OR FALSE INFOR	AS CAUSED CONFLICT
				DOWN OF PASSENGER CIFICALLY FORBIDDEN.	S ON [·]	THE N3 AND / OR NEA	R THE PAVILLION
			EHICLE MUST BE (INSURANCE	COVERED BY MOTOR V	EHICL	E INSURANCE AS WE	LL AS PERSONAL

		transport Department: Transport Province of KwaZulu-Natal		GAZETTE LGKZNG74-2018-JAN REGION: ALL
12.2	From Fred passenger along P1, Church Str proceed to Street, left	ILLE INCHANGA TO PIETERMAF lville Taxi Rank, turn right into P1- rs, right into N3, right into P418, rig rejoin N3 at Umlaas Road towards reet, right into East Street, left into o the Taxi Rank at corner of Berg a	RITZBURG 3 / R103 pass Radnor Caltex Filling Stat ht into P1-3, turn around at Camperdow Pietermaritzburg. From the N3 turn left Pietermaritz Street, right into Pine Stree and Retief Street and return into and alon o on – ramp into and along the N3 towar	/n Magistrate Court proceed into Old Greytown Road/ et, right into Berg Street and ng Berg Street, right into East
12.3	From Fred	ammarsdale, turn left into Kelly Ro	DALE 3, turn left into P245, turn right into P385 ad and rank Outside Bee Gee and retur	

			transport Department: Transport Province of KwaZulu-Natal			GAZETTE LGKZNG74-2018-JAN REGION: ALL
1)	Ар	plication N	Jumber: APP0096108	2)	Gazette Number: LG	KZNG74-2018-JAN
3)	ID	plicant: M NO. 67070 sociation:		4)	Applicant Address: P.O BOX 20021 EZAKHENI 3381	
5)		isting Lice NO. 28112	nce Holder: MJ ZWANE 55134080	6)	Existing Licence Hol PO BOX 2711 EZAKHENI LADYSMITH KWA-ZULU NATAL 3370	der Address:
7)		pe of appli ANSFER	cation: RENEWAL AND DECEASED	8)	Operating Licence N LGKZN0303000185	umber:
9)	Ve	hicle Type	: MINIBUS	10)	1 X 15 (SEATED) + 0	(STANDING)
11)	Re	gion: UTH	UKELA			
12.1		ROSBOON INBOUND	M TO LADYSMITH / LYLEE STREET TAXI RA	NK.		
		AND TURI	ROSBOOM TAXI RANK D367 INTO SKIETDF N LEFT INTO R103 OFFLOAD AND LOAD OF POORT, TURN INTO R103 AND TURN RIGHT	R ALO	NG SKIETDRIFT OFFL	OAD AND LOAD, TURN
		INBOUND				
			NSIMBINI TAXI RANK IN ROSBOOM GOOD D TURN RIGHT INTO N11 INTO LYELL STRE			O R103 OFFLOAD AND
		OUTBOUN	ND.			
		STREET II TURN INT RIGHT IN	LYELL STREET TAXI RANK TURN LEFT INT NTO N11 AND TURN LEFT INTO R103 ROAI O KIPOORT, OFFLOAD AND LOAD ALONG TO ROSBOOM TAXI RANK. ALTERNATIVEL AND LOAD THEN PROCEED INTO INSIMBI) AND KLIPC Y, FR	TURN RIGHT INTO SI ORT AND TURN INTO OM R103 ROAD TURN	KIETDRIFT ROAD AND D367 ROAD AND TURN I RIGHT INTO D367

			transpor Department: Transport Province of Kwa					LGKZ	ZETTE NG74-2018-JAN DN: ALL
1)	Ар	plication N	Number: APP0096	5118		2)	Gazette Numb	er: LGKZNG74	4-2018-JAN
3)	ID	plicant: Pl NO. 78072 sociation:		SSOCIATION		4)	Applicant Add 38 RADLIFFE F WOODLANDS 4004		
5)			nce Holder: NOT APPLICABLE	APPLICABLE		6)	Existing Licen NOT APPLICA		dress:
7)	Ту	pe of appli	cation: NEW OPE	RATING LICE	NCE	8)	Operating Lice	ence Number:	NOTAVAILABLE
9)	Ve	hicle Type	: MINIBUS TAXI			10)	1 X 9-16 (SEAT	ED) + 0 (STA	NDING)
11)	Re	gion: NINC	GIZMU 2						
12.1		GRIMSBY PENDLEB PENDLEB	ROAD, LEFT LEI	CESTER ROAL IT CROWE RO RETURN TO T	D TO ITS J AD AND T	UNCTIC	ON WITH PENDL ROUND AT CLAI	ÈBURY ROAE RWOOD HOS	PITAL GATE LEFT
12.2		ISIPINGO AND RETI	NK OPPOSITE TH ON M35, RIGHT A JRN, RIGHT INTC RANK AT REUNI	ALEXANDRA A	VENUE, R	IGHT IN	ITO THOMAS AV	/ENUE TO ŤH	E ISIPINGO RANK
12.3		AND RET	URN, RIGHT INTO	THOMAS AVE	ENUE, RIG	HT INT	CHURCH LAN	E, LEFT OLD	
12.4	•	R102/ PRO EAST TO	ATION TAXI RANI DSPECTON ROAL ITS JUNCTION W HT TO PROSPEC), ACROSS TH ITH JOYNER F	IE FREEW. ROAD, RIG	AY ON I	R102 TO ITS JUN NER ROAD, RIG	NCTION WITH GHT TO ITS JU	I THE AVENUE
12.5		PROSPEC LEFT INT ITS JUNC	CTON ROAD, ACR O AVENUE EAST	OSS THE FRE	EWAY ON	I R102 T I JOYNE	O ITS JUNCTIO ER ROAD, CONT	N WITH THE A	, LEFT INTO R102/ AVENUE EAST, IOYNER ROAD TO ALONG R102, OLD

2			transport Department: Transport Province of KwaZulu-Natal			GAZETTE LGKZNG74-2018-JAN REGION: ALL
1)	Ap	plication N	lumber: APP0096119	2)	Gazette Number: LG	KZNG74-2018-JAN
3)	١D	pplicant: LF NO. 75102 ssociation:		4)	Applicant Address: P.O. BOX 16 INCHANGA KWA-ZULU NATAL 3670	
5)			nce Holder: NOT APPLICABLE APPLICABLE	6)	Existing Licence Hole NOT APPLICABLE	der Address:
7)	Ту	pe of appli	cation: NEW OPERATING LICENCE	8)	Operating Licence N	umber: LKNKZN0127462
9)	Ve	hicle Type	: MINIBUS	10)	1 X 9 (SEATED) + 0 (S	STANDING)
11	Re	egion: DUR	BAN WEST			
12	1	CONDITI	ONS:			
		1. PASSE	NGERS MAY BE PICKED UP AND/OR SET D HICH SHALL EXCLUDE BUS STOPS.	DOWN	ONLY AT DESIGNATE	D TAXI RANK OR TAXI
			E IN BOUND TRIP TO DURBAN, PINETOWN D UP EN ROUTE FROM ENTERINGTHE N3			
		3. ON THE OR M13	E RETURN TRIP TO FREDVILLE, NO PASSE	NGER	RS MAY BE SET DOWN	UNTIL LEAVING THE N3
			OR RANKING ON PRIVATE PROPERTY IS I ANDLORD, A COPY OF WHICH MUST BE SI			WRITTEN PERMISSION
		ROUTE, A	UT HAVING ENTERED INTO AN AGREEMEN S CONTEMPLATED BY SECTION 88(2)(B) C PASSENGERS ON SUCH ROUTE IS NOT F IED TO THE BOARD.	OF AC	T 22 OF 2000, THE PIC	KING UP OR SETTING
		ACCOMO	IKS, WHETHER ON – STREET OR OFF – ST DATED IN THE DEMARCATED AREA MAY C ERE AT DESIGNATED HOLDING AREAS.			
		MUNICIPA	PERMITS OR LETTERS OF AUTHORITY MUS AL AREAS, IN PARTICULAR MAJOR TOWNS ARITZBURG AND DURBAN.			
		HAS BEEN SHOULD DUE TO IT THE BOAN	LOCATION OF ANY ROUTE OR PORTION O N APPROVED AND ALLOCATED IN GOOD F T TRANSPIRE THAT THE ROUTE OR PORT F HAVING BEEN APPROVED BASED ON IN RD OR AS A RESULT OF AN ERROR. IN SU D TO THE BOARD FOR CORRECTION.	AITH ION T CORR	AND THAT SUCH ROU HEREOF WILL, OR HA ECT OR FALSE INFOR	TE WILL BE INVALID S CAUSED CONFLICT MATION SUPPLIED TO
			G UP OR SETTING DOWN OF PASSENGER G CENTRE IS SPECIFICALLY FORBIDDEN.		THE N3 AND / OR NEA	R THE PAVILLION
		-	EHICLE MUST BE COVERED BY MOTOR VI INSURANCE	EHICL	E INSURANCE AS WEI	LL AS PERSONAL

		transport Department: Transport Province of KwaZulu-Natal		GAZETTE LGKZNG74-2018-JAN REGION: ALL
12.2	FREDVILL ROUTE 1 1. FREDV From Fred	ILLE INCHANGA TO CATO F dville Taxi Rank turn right into	RIDGE ABATTOIR P1-3/R103 turn right into P423/ Eddie Hag along the same route to Fredville in revers	
12.3	From Fred passenger along P1, Church St proceed to Street, left	ILLE INCHANGA TO PIETER dville Taxi Rank, turn right into rs, right into N3, right into P41 rejoin N3 at Umlaas Road tow reet, right into East Street, left to the Taxi Rank at corner of Bo	P1-3 / R103 pass Radnor Caltex Filling St 8, right into P1-3, turn around at Camperdo vards Pietermaritzburg. From the N3 turn le t into Pietermaritz Street, right into Pine Str erg and Retief Street and return into and a t into on – ramp into and along the N3 tow	own Magistrate Court proceed eft into Old Greytown Road/ reet, right into Berg Street and long Berg Street, right into East
12.4	From Fred	/ILLE INCHANGA TO HAMM/ dville Taxi Rank, turn right into ammarsdale, turn left into Kel	ARSDALE P1-3, turn left into P245, turn right into P3 ly Road and rank Outside Bee Gee and ref	
12.5	4.1.From F Road drop into Hillcre 4.2 From F Botha's Hi	ILLE INCHANGA TO HILLCR Fredville Taxi Rank, turn right oping passengers, right into Ol est Taxi Rank and return along Fredville Taxi Rank, turn left ir	EST into P1-3m, left into P245, left into N3, left d Main Road (R103) towards Hillcrest, left g the same route to Fredville in reverse. nto P1-3 proceed along P1-3/ R103 toward o Inanda Road, right into Hillcrest Taxi Rar	into Inanda Road (M33), Right s Hillcrest pass Drummond,
12.6	From Free Maytime S	LLE INCHANGA TO PINETO dville Taxi Rank, turn right into Stores, Kloof dropping passen	WN 9 P1-3, turn left into P245, left into N3, left i gers pass Fields Hill left into Old Main Roa ong the same route to Fredville in reverse.	d, right into Anderson Road into
12.7	From Fred Durban, pa right into N Road, left 600/609) a	VILLE INCHANGA TO DURBA dville Taxi Rank, turn right into ass Marianhill Toll Plaza, left i Market Road right into Service into Wills Road and rank at ap and return from Wills Road, let	AN P1-3, turn left into P 245 left into N3 and p nto Berea Road North, dropping passenge Road behind English Market, join Universi oproved ranks for which rank permits have ft into Lancers Road, left into Warwick Ave per the forward route in reverse	ers, becoming old Dutch Road, ity Avenue, right into Lancers been issued (500/289,

			transpol Department: Transport Province of Kw								LGKZ	ZET NG74-20 DN: ALL	018-JAN
1)	Ар	plication N	umber: APP009	6121		2	2)	Gazette	Numb	er: LGK	ZNG7	4-2018-	JAN
3)	ю	plicant: M NO. 60060 sociation:		ASSOCIATIOI	N	4	-)	Applicar A416 ZU FOLWEN KWAZUI 4126	ILO ST	REET /NSHIF)		
5)			nce Holder: NO APPLICABLE	T APPLICABLI	E	6	i)	Existing NOT AP			der Ad	dress:	
7)	Ту	pe of appli	cation: NEW OF	ERATING LIC	ENCE	8	5)	Operatir	ng Lice	ence Nu	umber	NOTA	/AILABLE
9)	Ve	hicle Type	: MINIBUS TAXI			1	0)	1 X 9-16	(SEAT	ED) + (0 (STA	NDING)	1
11)	Re	gion: NING	GIZMU 2										
12.1		GRIMSBY PENDLEB PENDLEB	UNION RAILWA ROAD, LEFT LE URY ROAD, RIG URY ROAD ANE D JOURNEY IN F	ICESTER RO. HT CROWE F RETURN TO	ad to I1 Road an	IS JUNC	CTIOI N AR	N WITH F OUND A ⁻	PENDL T CLAI	ÈBURY RWOO	' Roai D Hos	D, RIGH SPITAL (T GATE LEFT
12.2		ISIPINGO AND RETI	NK OPPOSITE T ON M35, RIGHT JRN, RIGHT INT RANK AT REUN	ALEXANDRA O CHURCH L	AVENU	E, RIGH	t int	TO THOM	1AS AV	/ENUE	TO Ť⊦	IE ISIPII	NGO RANK
12.3		AND RET	UNION HOSTEL JRN, RIGHT INT G OLD SOUTH ().	O THOMAS A	VENUE,	RIGHT	INTO	CHURC	H LAN	E, LEF ⁻	T OLD	MAIN R	OAD
12.4		R102/ PRO EAST TO	ATION TAXI RAN DSPECTON ROA ITS JUNCTION W HT TO PROSPE	ND, ACROSS 1 VITH JOYNER	THE FRE ROAD,	EWAY (on R Joyn	102 TO I	ts Jui .D, Rig		N WITH ITS JU	I THE A	VENUE N WITH
12.5		PROSPEC LEFT INT ITS JUNC	UNION HOSTEL CTON ROAD, AC O AVENUE EAS TION WITH R102 OAST ROAD.	ROSS THE FF	REEWAY CTION V	ON R10	02 TO YNE	D ITS JUI R ROAD,	NCTIO CONT	N WITH	THE .	ÁVENUI JOYNEF	E EAST, R ROAD TO

			transport Department: Transport Province of KwaZulu-Natal		GAZETTE LGKZNG74-2018-JAN REGION: ALL	
1)	٨п		Jumber: APP0096124	2)	Gazette Number: LGKZNG74-2018-JAN	
3)	Ap ID	oplicant: Bl NO. 53102	HAGWATHEE SINGH	2) 4)	Applicant Address: P.O. BOX 65586 RESERVOIR HILLS	
					4090	
5)			nce Holder: NOT APPLICABLE APPLICABLE	6)	Existing Licence Holder Address: NOT APPLICABLE	
7)	Ту	pe of appli	cation: NEW OPERATING LICENCE	8)	Operating Licence Number: NOTAVAILABLE	
9)	Ve	hicle Type	: MINIBUS	10)	1 X 15 (SEATED) + 0 (STANDING)	
11)		gion: DUR	BAN CENTRAL			
12.1		POMERO	Y TO DUNDEE			
		HELPMEK		ÚNDE	EN LEFT ONTO R33 FOLLOW R33 TO EE, FROM WILSON STREET (R68) TURN RIGHT (R68) TURN LEFT INTO TAXI RANK OFF LOCAL	
12.2		FROM DU	RBAN TO BULWER			
		INBOUND				
		FROM AP		PROC	2, TURN RIGHT INTO GREY STREET, AND CEED ALONG GREY STREET, TURN RIGHT HT INTO N3, ALONG THE N3, FROM THE N3	
		OUTBOUN	ND			
		TURN LEF BEREA RO PROCEED	T OLD MAIN ROAD, RIGHT CROMPTON ST DAD NORTH, INTO OLD DUTCH ROAD, BEC		RIGHT INTO N3, PROCEED ALONG N3, AND F, LEFT INTO M13, LEFT INTO N3, LEFT INTO NG ALICE STREET, INTO RANK 22, RANK 38, FREET, LEFT INTO LORNE STREET, LEFT INTO	
12.3		FROM DU	RBAN TO GREYTOWN			
		INBOUND				
	FROM APPROVED TAXI RANK ON ALICE STREET RANK 22, TURN RIGHT INTO GREY STREET, AND FROM APPROVED TAXI RANK 38 ON GREY STREET, PROCEED ALONG GREY STREET, TURN RIGHT INTO LEOPOLD STREET, INTO CANNONGATE ROAD, RIGHT INTO N3, PROCEED ALONG THE N3, AND ARRIVING AT OFF-RAMP INDICATING PIETERMARITZBURG, TURN RIGHT GREYTOWN ROAD, PROCEED ALONG GREYTOWN ROAD, INTO GREYTOWN AND RANK.					
		OUTBOUN	ND			
		LEFT M13 NORTH, II	, LEFT OLD MAIN ROAD, RIGHT CROMPTO NTO OLD DUTCH ROAD, BECOMING ALICE	N STF	I ROAD, LEFT INTO N3, PROCEED ALONG N3, REET, LEFT M13, LEFT N3, LEFT BEREA ROAD EET, INTO RANK 22, RANK 38, PROCEED RNE STREET, LEFT GREY STREET AND RANK.	

	transport Department: Transport Province of KwaZulu-Natal	GAZETTE LGKZNG74-2018-JAN REGION: ALL
12.4	FROM DURBAN TO PIETERMARITZBURG	
	INBOUND	
	FROM APPROVED TAXI RANK ON ALICE STREET, TURN RIGHT INTO GREY S APPROVED TAXI RANK 38, GREY STREET, PROCEED ALONG GREY STREET, LEOPOLD STREET, INTO CANNONGATE ROAD, RIGHT INTO N3, ALONG THE I RAMP INDICATING PIETERMARITZBURG, TURN LEFT INTO GREYTOWN ROAI ARRIVING AT MARKET SQUARE ON CHURCH STREET AND RANK.	TURN RIGHT INTO N3, AND ARRIVING AT OFF-
	CONDITIONS	
	PASSENGERS TO BE DROPPED OFF ONLY AT DESIGNATED MINIBUS TAXI S PICKING UP OF PASSENGERS IN THE PINETOWN AREA.	TOPPING AREA AND NO
	OUTBOUND	
	FROM MARKET SQUARE RANK, PROCEED ALONG CHURCH STREET, RIGHT N3, LEFT M13, LEFT OLD MAIN ROAD, RIGHT CROMPTON STREET, LEFT INTO INTO BEREA ROAD NORTH, INTO OLD DUTCH ROAD, BECOMING ALICE STRE RANK 38, PROCEED ALONG ALICE STREET, INTO LEFT ALBERT STREET, LEF LEFT GREY STREET AND RANK.	O M13, LEFT INTO N3, LEFT EET, INTO RANK 22. FROM
12.5	FROM HARDING TAXI RANK TO DURBAN APPROVED TAXI RANK IN HARDING STREET UPON REACHING THE INTERSECTION, TURN LEFT INTO LIVINGSTO APPROACHING LIVINGSTONE / HAWKINS STREET INTERSECTION, TURN RIG LEADING TO N2. PROCEED ALONG N2 AND TURN TO THE RIGHT (EAST) PRO INTO JOYNER ROAD, TURN LEFT INTO PROSPECTON ROAD, TURN RIGHT TO RIGHT TO OLD MAIN ROAD (TE HUIS), TURN RIGHT TO MOBENI ROAD JOIN F (PENDLEBURY ROAD), TO RANK 59A (OFFLOAD & LOAD), (SWINTON ROAD), J YOU JOIN SMITH STREET, WARWICK AVENUE, OLD DUTCH ROAD, CENTENA STREET, WARWICK AVENUE, OLD DUTCH ROAD, CENTENARY LOAD AND REURN ALONG THE FORWARD ROUTE IN REVERSE.	NE STREET UNTIL GHT INTO HAWKINS STREET DEEED AND TURN LEFT O WILCOX ROAD, TURN IIMALAYAS ROAD PROCEED TO N2 UNTIL RY UNTIL YOU JOIN SMITH
12.6	FROM APPROVED TAXI RANK NO 22 IN ALICE STREET(JOHANNES NKOSI), LE YENGWA STEET, CROSS ARGYLE ROAD AND JOIN M4, RIGHT TO N2 PROCEI DOKODWENI PLAZA OFFRAMP AND JOIN R34, PASS GINGINDLOVU, PASS ES PASS GLUCKSTAD, BEFORE VRYHEID TURN LEFT TO R33, PASS PAULPIETE RETIEF,PASS AMSTERDAM, RIGHT TO N17, LEFT TO R541, PASS BADPLAAS, R40, RIGHT TO OLD PRETORIA ROAD, PROCEED UNTIL REACHING NELSPRU RETURN ON THE SAME ROUTE TO DURBAN.	ED UNTIL REACHING SHOWE, PASS MELMOTH, RSBURG, PASS PIET RIGHT TO R3G, LEFT TO
12.7	FROM 43B OGLE ROAD AUSTERVILLE, TO POINTS WITHIN A RADIUS OF 50 (F THEREFROM AND RETURN.	FIFTY) KILOMETERS

K		a transport			CAZETTE	
2		Department:			GAZETTE	
	ALL STREAME SALE	Transport Province of KwaZulu-Natal			REGION: ALL	
1)		n Number: APP0096127	2)	Gazette Number: LG	KZNG74-2018-JAN	
3)	Applicant	E DLAMINI	_, 4)	Applicant Address:		
		06235666081 on: DUKUDUKU TAXI ASSOCIATION	·	P O BOX 9684 ST LUCIA KWA-ZULU NATAL 3936		
5)		icence Holder: NOT APPLICABLE T APPLICABLE	6)	Existing Licence Hol NOT APPLICABLE	der Address:	
7)	Type of ap	plication: NEW OPERATING LICENCE	8)	Operating Licence N	umber: NOTAVAILABLE	
9)	Vehicle Ty	rpe: MINIBUS	10)	1 X 12 (SEATED) + 0	(STANDING)	
11)		MKHANYAKUDE				
12.1	11.FRC	M KOKSTAD TO OTHER PROVINCES: FRE	ESTATE,	GAUTENG, CAPE, ET	C.	
	TO UM COMM WARD ALONG KOKST		OND, THO IN N3 DR TO STANI UMALAN	ORNVILLE JOIN ALEX OP AND PASS HOWIC DERTON THROUGH R GA AND ON RETURN	ANDRA ROAD TO CK, HARRISMITH, 50/R546/R547/R25 AND BY THE SAME ROUTE TO	
12.2	RETUR	APPROVED TAXI RANK IN MOOI RIVER TO N. MOOI RIVER TAXI RANK KPX 0088 TO P1-7				
		ANK AND RETURN OFF LOADING AND LOA			SF 109 TO HEATHINHOLD	
12.3		ER SERVICE FROM MAHLABATHINI ULUN NO PICKING UP OR SETTING DOWN OF PA			HIN KZN PROVINCE	
12.4	KWAG ENYAN KWALA	KWANKUZI PICK UP AND DROP OFF AT K AZU, KWATHEMBA AND TURN LEFT INTO F IAZANENI, MGQWABAGQWABENI, E19, CH HLUMLENZE, NORDALE THEN INTO MTUE ARD ROUTE IN REVERSE	R618, NTO IECKERS	OKOZWENI, GAWUZA, , ECROSINI, NATAL TI	B86, E22, MBER, SAFCOL, 121,	
12.5	.5 DEPART FROM DUKUDUKU NORTH (KHULA VILLAGE) PICK UP AND DROP OFF AT KWANTOMBELA, KWAMSIMANGO, KWAHLUMIZINGWE, KWADUBE, KWAXABA, EDIBHENI, KWANKOSI, KWAMBOKAZI, KWASANGWENI, KWANGCULAZA, KWANTULI, AND KWAMKHWEBEZI. TURN LEFT INTO R618. DROP OFF AND PICK-UP AT KWAMKHWANAZI, WHITE CITY, NDONYANA, KWANDABA, KWASITHOLE, EPOWER, THAWULENI TO ST. LUCIA TAXI RANK AND RETURN THE FORWARD ROUTE IN REVERSE.					
12.6	.6 DEPART FROM DUKUDUKU NORTH (KHULA VILLAGE) PICK UP AND DROP OFF AT KWANTOMBELA, KWAMSIMANGO, KWAHLUMIZINGWE, KWADUBE, KWAXABA, EDIBHENI, KWANKOSI, KWAMBOKAZI, KWASANGWENI, KWANGCULAZA, KWANTULI, KWAMKHWEBEZI. TURN LEFT INTO R618 THEN INTO KHAYELISHA, NTOKOZWENI, GAWUZA, B86,22, EZINYAMENI, EMAGWABABENI, E19, CHECKERS, MONZ CLINIC, FROM CLINIC TO DUKUDUKU, RE-SETTLEMENT AND BACK TO MONZI ROAD, TURN LEFT AT ESLANGENI AND RETURN THE FORWARD ROUTE IN REVERSE.				KOSI, KWAMBOKAZI, TO R618 THEN INTO E19, CHECKERS, MONZI	
12.7	CHART	ER SERVICE				
	FROM	DUKUDUKU TAXI RANK TO POINT WITHIN	THE PRO	VINCE OF KZN ONLY		
	NO PICKING UP OR SETTING DOWN OF PASSENGERS EN ROUTE.					

			transport Department: Transport Province of KwaZulu-Natal			GAZETTE LGKZNG74-2018-JAN REGION: ALL
1)	Ар	plication N	lumber: APP0096141	2)	Gazette Number: LG	KZNG74-2018-JAN
3)	ID	plicant: TF NO. 72060 sociation:		4)	Applicant Address: 6 PENGUIN WALK YELLOWWOOD PAR DURBAN KWA ZULU-NATAL	К
					4000	
5)			nce Holder: NOT APPLICABLE PPLICABLE	6)	Existing Licence Hol NOT APPLICABLE	der Address:
7)	Ту	pe of appli	cation: NEW OPERATING LICENCE	8)	Operating Licence N	umber: NOTAVAILABLE
9)	Ve	hicle Type	: MINIBUS TAXI	10)	1 X 9-16 (SEATED) +	0 (STANDING)
11)	Re	gion: NING	GIZMU 2			
12.1		SWALES (ROAD, GA RANK. AL ROAD, IN CLAIRWO PENDLEB INTO MON BLAMEY F MANGOSU AND RETU RESTRICT PENDLEB (SOUTHEF LEFT INTO RICHARDS (M16) ANE MANGOSU IN REVER	BN001710, ROUTE 10A (IV) DALTON TAXI F DFF-RAMP, RIGHT INTO SOUTH COAST RC LE STREET, MOORE ROAD, RIGHT INTO S TERNATIVELY SOUTH COAST ROAD, WESI TO WILLIAMS ROAD / SYDNEY ROAD, INTO OD VIA MONTCLAIR - MANGOSUTHU HIGH URY ROAD, RIGHT INTO LEISCESTER ROA ITCLAIR ROAD, RIGHT INTO WOOD ROAD, ROAD, RIGHT INTO SOUTH COAST ROAD, N JTHU HIGHWAY, OLD SOUTH COAST ROAD, RIGHT INTO SOUTH COAST ROAD, RIGHT I TION : NO PICKING UP OF PASSENGERS W URY ROAD UNTIL REACHING SOUTH COAST ROAD INTO GRAYS INN ROAD AND SON ROAD INTO WESELEY ROAD LEFT INTO D PROCEED TO SOUTH COAST ROAD LEFT JTHU HIGHWAY AND PROCEED TO START SE. CONDITIONS: NO PICKING UP OF PASS TED FOR UMLAZI.)AD, II YDNE LEY R DAL1 WAY, D, LE INTO MANG D, SO INTO INTO INTO ST RC D PRO TO LIC INTC INTC	NTO EDWIN SWALES Y ROAD / WILLIAMS F OAD, MAYDON ROAD ON TAXI RANK. (V) C LEFT OLD SOUTH CO FT INTOP KENYON HO ROLAND CHAPMAN I OSUTHU HIGHWAY U JTH COAST ROAD, RI MANGOSUTHU HIGHW THE MONTCLAIR AR OAD. (VII) BLUFF MANO RVICES ROAD RIGHT CEED RIGHT INTO TA CEED RIGHT INTO TA SOUTH COAST ROA OINT AS PER THE FO	VC DRIVE, INTO UMBILO ROAD TO DALTON TAXI I, LEFT INTO MOORE LAIRWOOD: (A) DAST, LEFT INTO OWDEN ROAD, RIGHT DRIVE, RIGHT INTO IMLAZI (B) CLAIRWOOD IGHT INTO SIRDAR ROAD, VAY UMLAZI. E FROM ENTERING GOSUTHU HIGHWAY, M4 INTO DURANTA ROAD INTO DURANTA ROAD RA ROAD, INTO FT INTO BLUFF ROAD D RIGHT INTO DRWARD ROUTE ROUTE
12.2	2	FROM THI INTO MAR (M30) OFF PROCEED EZINMBU2 FROM EZI ROAD, LE	TO UMLAZI (A,B,C & W) E TAXI RANK ON RUSSELL STREET, ALONG KET ROAD, INTO CHIEF ALBERT LUTHULI FRAMP, INTO MANGOSUTHU HIGHWAY, RI ALONG ANY OF ROUTES (1) OR (2) IN REV ZINI TO UMLAZI (A, B, C & W) MBUZINI TAXI RANK, RIGHT INTO PRINCE FT INTO MANGOSUTHU HIGHWAY, RIGHT ROAD AND PROCEED ALONG ROUTES (1)	FREE GHT I VERS MCW. INTO	WAY (M4), INTO MAN NTO SOLOMON MAHI E TO THE STARTING I AYIZENI ROAD, INTO S SOLOMON MAHLANG	GOSUTHU HIGHWAY LANGU ROAD, AND POINT. SIBUSISO MADAKANE SU ROAD, LEFT INTO

		transport Department: Transport	GAZETTE LGKZNG74-2018-JAN
- Caloban	LUE SALVE	Province of KwaZulu-Natal	REGION: ALL
12.3	UMLAZI T	TO DURBAN.	
	1 Y /	TREET NORTH TAXI RANK INTO THE M4, RIGHT INTO WEST STREET,	FIELD STREET, PINE
	STREET,	RSITY AVENUE TAXI RANK INTO M4, LEFT INTO MOORE ROAD, WARV SOLDIERS WAY, PINE STREET, RUSSELL STREET, LEOPOLD ROAD, NIVERSITY AVENUE TAXI RANK.	
	(III)POINT ROAD, IN	TROAD INTO WEST STREET, RIGHT INTO POINT ROAD, WATERFRON TO SHEPSTONE STREET, BAY TERRACE, STANGER STREET, PINE S OR PINE STREET.	
	(IV) DALT SOUTH C ROAD, RI COAST R ROAD/SY	ON TAXI RANK: M4 (SOUTHERN FREEWAY), LEFT EDWIN SWALES OF COAST ROAD, INTO EDWIN SWALES VC DRIVE, INTO UMBILO ROAD, O IGHT INTO SYDNEY ROAD/ WILLIAMS ROAD TO DALTON TAXI RANK. / COAD, WISELY ROAD, MAYDON ROAD, LEFT INTO MOORE ROAD, INTO ONEY ROAD, INTO DALTON ROAD TAXI RANK.	GALE STREET, MOORE
	ÌNTO PEN INTO MOI BLAMEY (B) CLAIF INTO SIR	WOOD RWOOD VIA MONTCLAIR - MANGOSUTHU HIGHWAY, LEFT OLD SOUTH NDLEBURY ROAD, RIGHT INTO LEICESTER ROAD, LEFT INTO KENYOI NTCLAIR ROAD, RIGHT INTO WOOD ROAD, INTO ROLAND CHAPMAN ROAD, RIGHT INTO SOUTH COAST ROAD, MANGOSUTHU HIGHWAY RWOOD – MANGOSUTHU HIGHWAY, OLD SOUTH COAST ROAD, SOU' DAR ROAD, AND RETURN ALONG SOUTH COAST ROAD, RIGHT INTO YUMLAZI.	N HOWDEN ROAD, RIGHT DRIVE, RIGHT INTO .UMLAZI. TH COAST ROAD, RIGHT
	RESTRIC PENDLEE (VI) JACO (A). MAN	TION : NO PICKING UP OF PASSENGERS WITHIN THE MONTCLAIR A BURY ROAD UNTIL REACHING SOUTH COAST ROAD.	OFF-RAMP, RIGHT INTO
	CHAMBEI ROAD, LE		
		OBS VIA WERNA- MANGOSUTHU HIGHWAY, SOUTH COAST ROAD, RIG ONTINUE ALONG HIMALAYAS ROAD AND CONTINUE AS PER ROUTE ==-	
	MANGOS RIGHT IN INTO TAR INTO BLU RIGHT IN	UTHU HIGHWAY, M4 (SOUTHERN FREEWAY), HIMALAYAS OFF-RAMF TO DURANTA ROAD, LEFT INTO TARA ROAD, INTO GRAYS INN ROAD RA ROAD, INTO RICHARSON ROAD, INTO WESELY ROAD LEFT INTO L JFF ROAD (M16), AND PROCEED TO SOUTH COAST ROAD LEFT INTO TO MANGOSUTHU HIGHWAY AND PROCEED TO STARTING POINT AS N REVERSE.	, AND PROCEED RIGHT IGHTHOUSE ROAD, LEFT SOUTH COAST ROAD,
	CONDITIO	ONS: NO PICKING UP OF PASSENGERS ALONG THE ROUTE OTHER T	HAN THOSE D.
12.4	MANGOS ROAD, LE POINT RO INTO RUS	AWELENI TAXI RANK ALONG ANY OF THE ROUTES TO MANGOSUTH SUTHU HIGHAY, INTO R102, LEFT INTO HIMALAYAS ROAD OFF RAMP, EFT INTO CHIEF ALBERT LUTHULI FREEWAY (M4), RIGHT INTO WEST DAD, RIGHT INTO BAY TERRACE, RIGHT INTO SHEPSTONE ROAD, LE SSELL STREET, AND PROCEED TO THE RANK IN RUSSELL STREET	RIGHT INTO HIMALAYAS STREET, RIGHT INTO FT INTO PINE STREET,
	HIGHWAY HIGHWAY EZIMBUZ REVERSE	/AWELWENI TAXI RANK ALONG ANY OF THE ROUTES INTO AND ALO Y, LEFT INTO PRINCE MSHIYENI HOSPITAL AND RETURN, TURNING R Y, LEFT INTO SIBUSISO MDAKANE ROAD, INTO PRINCE MCWAYIZENI IINI TAXI RANK AND RETURN TO EMAWELWENI TAXI RANK ALONG TH E."4. RETURN JOURNEY:	RIGHT INTO MANGOSUTHU ROAD, PROCEED TO IE SAME ROUTE IN
	STREET, (M4), INT(TO UMLAZI (A,B,C & W) "FROM THE TAXI RANK ON RUSSELL STREE" LEFT INTO LEOPOLD STREET, INTO MARKET ROAD, INTO CHIEF ALE O MANGOSUTHU HIGHWAY (M30) OFF RAMP, INTO MANGOSUTHU HI IN MAHLANGU ROAD, AND PROCEED ALONG ANY OF ROUTES IN REV	BERT LUTHULI FREEWAY GHWAY, RIGHT INTO
	FROM EZ ROAD, LE	ZIMBUZINI TAXI RANK, RIGHT INTO PRINCE MCWAYIZENI ROAD, INTO EFT INTO MANGOSUTHU HIGHWAY, RIGHT INTO SOLOMON MAHLANG II ROAD AND PROCEED ALONG ROUTES (1) OR (2) TO THE STARTING	GU ROAD, LEFT INTO

	transport Department: Transport	GAZETTE LGKZNG74-2018-JAN REGION: ALL
and a second	Province of KwaZulu-Natal	REGION: ALL
12.5	M.N.R. UMLAZI WEST TAXI ASSOCIATION.	
	DURBAN METRO-DURBAN METRO.	
	FROM THE CORNER OF NQEWELE ROAD AND UKHOZI ROAD ROAD, LEFT INTO ROAD NO 804, INTO ZIHLAHLA ROAD, RIGH MANGOSUTHU HIGHWAY AND PROCEED TO CNR RD 1202 A (EZINDONGENI).	HŤ INTO UKHOZI RÓAD, LEFT INTO
12.6	2. FROM CORNER NGQWELE ROAD AND UKHOZI ROAD (UMI INTO MANGOSUTHU HIGHWAY, AND PROCEED TO CORNER HIGHWAY (EZINDONGENI).	
12.7	FROM THE CORNER OF NGQWELE ROAD AND UKHOZI ROAD ROAD, RIGHT INTO MANGOSUTHU HIGHWAY, LEFT INTO JOS LEFT INTO ROAD NO.1103, RIGHT INTO MANGOSUTHU HIGH	SIÀH DLAMINI ROAD, INTO ROAD NO.1102,
12.8	FROM THE CORNER OF NGQWELE ROAD AND UKHOZI ROAD RIGHT INTO MANGOSUTHU HIGHWAY, LEFT INTO JOSIAH DL LEFT INTOROAD NO.108075 AND RETURN, LEFT INTO MPEVU RIGHT INTO MPEVU ROAD, RIGHT INTO ROAD NO.1002, LEFT MANGOSUTHU HIGHWAY AND PROCEED EZINDONGENI.	LAMINI ROAD, RIGHT INTO MPEVU ROAD, U ROAD, LEFT INTO SCQALABA AVENUE,
12.9	FROM THE CORNER OF NGQWELE ROAD AND UKHOZI ROAD ROAD, INTO ROAD NO.1103, LEFT INTO ROAD NO.1204 AND I	
12.10	FROM THE CORNER OF NGQWELE ROAD AND UKHOZI ROAD ROAD, LEFT INTO MANGOSUTHU HIGHWAY, RIGHT INTO RO INTO ROAD NO.1204 AND PROCEED TO EZINDONGENI.	
12.11	FROM CORNER OF NGQWELE ROAD AND UKHOZI ROAD (UM LEFT INTO MANGOSUTHU HIGHWAY, RIGHT INTO ROAD NO. ROAD NO.1403, LEFT INTOPHILA NDWANDWE ROAD, LEFT IN PROCEED TO EZINDONGENI.	.1204, LEFT INTO ROAD NO.1203, INTO
12.12	FROM THE CORNER OF NGQWELE ROAD AND UKHOZI ROAD ROAD, INTO ROAD NO.1103, RIGHT INTO MABHUDU ROAD, L MAPHUTHA ROAD, AND RETURN ALONG MAPHITHA ROAD, L MAPHITHA ROAD, AND RETURN ALONG MAPHUTHA ROAD, L MABHUDA ROAD, RIGHT INTO ROAD NO.1103, LEFT INTO RO EZINDONGENI.	EFT INTO MQANGALA ROAD, RIGHT INTO LEFT INTO MQANGALA ROAD, RIGHT INTO LEFT INTO MQANGALA ROAD, RIGHT INTO
12.13	FROM CORNER OF NGQWELE ROAD AND UKHOZI ROAD (UM LEFT INTO MNAGOSUTHU HIGHWAY, LEFT INTO ROAD NO. 4 INTO SOLOMON MAHLANGU ROAD, LEFT INTO MANGOSUTH	103, RIGHT INTÓ VENI YENI ROAD, RIGHT
12.14	FROM ALL THE ROUTES (1-) ABOVE INTO MANGOSUTHU HIG (A) EMAWELENI LEFT INTO ROAD NO. 2003 AND PROCEED TO EMALWENI AN ANY OF THE ROUTES ABOVE.	
	(B) UMSHIYENI HOSPITAL LEFT INTO ROAD LEADING TO EMSHIYENI HOSPITAL DROPF AND RETURN TO UMLAZI STATION ALONG ANY OF THE ROU	
	(C) EZIMBUZINI TAXI RANK: RIGHT INTO VENI YENI ROAD, INTO ROAD NO 12, INTO OLD S STATION TO DROP OFF PASSENGERS AND RETURN ALONG 12 AND PROCEED TO EZIMBUZINI TAXI RANK.	
	RETURN: FROM EZIMBUZINI TAXI RANK, INTO ROAD NO 12 INTO VENI PROCEED ALONG ANY ROUTES (1-9) ABOVE.	YENI, MANGOSUTHU HIGHWAY AND
12.15	FROM APPROVED TAXI RANK IN UMLAZI (M.N.R. UMLAZI WE KWAZULU-NATAL ONLY. NO PICKING UP OR SETTING DOWN	

۱.

		transport Department: Transport Province of KwaZulu-	Natal		GAZETTE LGKZNG74-2018-JAN REGION: ALL
12.16	FROM AL	L THE ROUTES (1 – 9)	ABOVE INTO MANGOS	SUTHU HIGHWAY THEN.	
		MAWELENI: LEFT INTO STATION ALONG ANY		PROCEED TO EMAWELE DVE.	NI AND RETURN TO
				ADING TO EMSHIYENI HO LAZI STATION ALONG AN	
	COAST R	OAD, TO REUNION ST	ATION TO DROP OFF I	NI ROAD, INTO ROAD NO. PASSENGERS AND RETU EZIMBUZINI TAXI RANK.	IRN ALONG OLD SOUTH
	RETUR	RN.			
		IMBUZINI TAXI RANK, I D ALONG ANY OF ROL		TO VENI YENI, MANGOSU	THU HIGHWAY AND
		ILAZI TO DURBAN: TREET NORTH TAXI R	ANK: INTO THE M4, RI	GHT INTO WEST STREET	, FIELD STREET, PINE
	STREET,			NTO MOORE ROAD, WAF LEOPOLD ROAD, MARKE	
	(III) POINT SHEPSTO	T ROAD: WEST STREE ONE STREET, LEFT INT	T, RIGHT INTO POINT O PINE STREET TO P	ROAD, RIGHT INTO BAY ⁻ INE STREET OR UNIVERS	TERRACE, RIGHT INTO BITY AVENUE TAXI RANK.
	SOUTH C ROAD, RI COAST R	COAST ROAD, INTO ED GHT INTO SYDNEY RO	WIN SWALES VC DRIV AD / WILLIAMS ROAD IAYDON ROAD, LEFT	LEFT EDWIN SWALES OF /E, INTO UMBILO ROAD, TO DALTON TAXI RANK. INTO MOORE ROAD, INTO	GALE STREET, MOORE ALTERNATIVELY SOUTH
	ÌNTO PEN	RWOOD VIA MONTCLA IDLEBURY ROAD, RIGI NTCLAIR ROAD, RIGHT	T INTO LEISCESTER	GHWAY, LEFT OLD SOUT ROAD, LEFT INTO KENYO NTO ROLAND CHAPMAN ANGOSUTHU HIGHWAY U	ON HOWDEN ROAD, RIGHT DRIVE, RIGHT INTO
					TH COAST ROAD, RIGHT MANGOSUTHU HIGHWAY
		TION : NO PICKING UF SURY ROAD UNTIL REA		ITHIN THE MONTCLAIR A T ROAD.	REA FROM ENTERING
	(VI) JACO	BS:			
	DÚRANTA CHAMBE	A ROAD, LEFT INTO LA	NSDOWNE ROAD, RIG	WAY), HIMALAYAS ROAD GHT INTO LERWICK ROAE INTO SOUTH COAST RO	
	(B).JACOE	BS VIA WERNA- MANG		OUTH COAST ROAD, RIG	

		transport Department: Transport Province of KwaZulu-Natal		GAZETTE LGKZNG74-2018-JAN REGION: ALL
12.17	UMLAZI T	O PINETOWN.		
	11.1- VIA	NEW GERMANY.		
	RAMP RIC	GHT INTO STAPLETON ROAD, LEF PSTONE ROAD, RIGHT INTO CRO	9 (WESTERN FREEWAY), M13, LEF 1 INTO OLD MAIN ROAD, RIGHT IN MPTON STREET, RIGHT INTO HILL	TO ESKIM ROAD, LEFT
	11.2- OLD	MAIN ROAD.		
	RAMP RIC		9 WESTERN FREEWAY, M13 LEFT I 1 INTO OLD MAIN ROAD, LEFT INTO 0 TAXI RANK.	
	11.3- WES	STMEAD.		
	INTO WES	STMEAD ROAD, RIGHT INTO ALBEI 2D ROAD, RIGHT INTO GILLITS ROA	WESTERN FREEWAY, RIGHT INTO RT ROAD, LEFT INTO ALEXANDER AD, LEFT INTO RICHMOND ROAD, I TO HILL STREET AND PROCEED T	ROAD, LEFT INTO INTO OLD MAIN ROAD,
12.18		TO ROAD NO.403 AND RÈTURN, RI	2003) ALONG ROAD 2003, LEFT IN GHT INTO SOLOMON MAHLANGU,	
12.19	ROAD, RI		2003), ALONG ROAD 2003, RIGHT IN ROAD NO.304, RIGHT INTO VENIYE SUTHU HIGHWAY.	
12.20	DALTON	TAXI RANK		
	INTO EDV		WIN SWALES OFF-RAMP, RIGHT II ILO ROAD, GALE STREET, MOORE DN TAXI RANK.	
		TIVELY SOUTH COAST ROAD, WE LIAMS ROAD / SYDNEY ROAD, INT	SLEY ROAD, MAYDON ROAD, LEFT O DALTON TAXI RANK.	FINTO MOORE ROAD,
	PÉNDLEB	WOOD VIA MONTCLAIR - MANGOS SURY ROAD, RIGHT INTO LEISCES NTCLAIR ROAD, RIGHT INTO WOO	SUTHU HIGHWAY, LEFT OLD SOUT FER ROAD, LEFT INTOP KENYON F D ROAD, INTO ROLAND CHAPMAN ROAD, MANGOSUTHU HIGHWAY	IOWDEN ROAD, RIGHT DRIVE, RIGHT INTO
		UTHU HIGHWAY, OLD SOUTH COA	ST ROAD, SOUTH COAST ROAD, F , RIGHT INTO MANGOSUTHU HIGH	
		TION : NO PICKING UP OF PASSEN SURY ROAD UNTIL REACHING SOU	IGERS WITHIN THE MONTCLAIR AI TH COAST ROAD.	RE FROM ENTERING
	(VII) BLUF	F		
	ROAD RIC RIGHT IN ROAD LEI COAST R	GHT INTO DURANTA ROAD LEFT IN TO TARA ROAD, INTO RICHARDSC FT INTO BLUFF ROAD (M16) AND P	HERN FREEWAY), HIMALAYAS OFF ITO TARA ROAD INTO GRAYS INN N ROAD INTO WESELEY ROAD LE ROCEED TO SOUTH COAST ROAE IIGHWAY AND PROCEED TO STAR	ROAD AND PROCEED FT INTO LIGHTHOUSE D LEFT INTO SOUTH
	CONDITIC FOR UML		ERS ALONG THE ROUTE OTHER 1	THAT THOSE DESTINATED

		transport		GAZETTE
07		Department:	-	LGKZNG74-2018-JAN
		Transport Province of KwaZulu-Nat	al	REGION: ALL
12.21	ONTO OL MUNICIPA ROUTE:1. ISIPINGO	D SOUTH COAST ROAD, F AL RANK ?32? IN MOBENI .2. FROM APPROVED MUN RIGHT ONTO POROSPEC	NK A IN ISIPINGO NORTH ONTO OLD MAIN RIGHT ONTO SOUTH COAST ROAD DIRECT DROPPING AND PICKING PASSENGERS A NICIPAL RANK ?A? IN ISIPINGO NORTH ON CTON ROAD, LEFT ONTO SOUTH COAST RO IN MOBENI DROPPING AND PICKING PAS	T TO APPROVED ND RETURN.ALTERNATIVE TO OLD MAIN ROAD OAD, DIRECT TO
12.22	ONTO PR RIGHT ON	OSPECTON ROAD, LEFT	IK A IN ISIPINGO NORTH ONTO OLD MAIN I ONTO SOUTH COAST ROAD, LEFT ONTO F ITO CROWE ROAD TO CLAIRWOOD HOSPI RN.	PENDLE BURY ROAD,
12.23	CORNER RANK).	OF NGQWELE ROAD AND) UKHOZI ROAD UMLAZI STATION - DURBA	AN (PINE STREET TAXI
	RIGHT IN LEFT INT SIQANDU RIGHT IN PROCEEI	TO MANGOSUTHU HIGHW O ROAD NO 108075 AND F I ROAD AND RETURN ALO TO ROAD NO 1002 LEFT II	ROAD AND UKHOZI ROAD (UMLAZI STATIO /AY LEFT INTO JOSIAH DLAMINI ROAD RIG RETURN LEFT TO MPEVU ROAD LEFT INTO ING SINQANDU INTO SOQALABA AVENUE NTO ROAD 1103 RIGHT INTO MANGOSUTH OAD AND LOAD TURN INTO THE M4 RIGH (.	SHT INTO MPEVU ROAD O SOQALABA AVENUE INTO RIGHT INTO MPEVU ROAD IU HIGHWAY AND
12.24	CORNER TAXI RAN		D UKHOZI ROAD UMLAZI STATION - DURBA	AN (UNIVERSITY AVENUE
	ROAD LE	FT INTO ROAD NO 1204 A O MOORE ROAD WARWIC	ROAD AND UKHOZI ROAD (UMLAZI STATIC ND PROCEED TO EZINDONGENI OFFLOAD XK AVENUE, ALICE STREET RIGHT INTO GF ARKET, SERVICE ROAD, UNIVERSITY AVEN	AND LOAD TURN INTO M4 REY STREET, PINE STREET,
12.25	. CORNE	R OF NGQWELE ROAD AN	ND UKHOZI ROAD UMLAZI STATION – JACC	DBS.
	ROAD LE MANGOS (EZINDON HIMALAY, INTO LER COAST R 11.B. JAC	FT INTO ROAD NO 804, IN UTHU HIGHWAY AND PRO NGENI) OFFLOAD AND LO AS ROAD OFF RAMP, RIG WICK ROAD, LEFT INTO O OAD AND RETURN ALONO	SUTHU HIGHWAY, SOUTH COASTS ROAD, I	RÓAD, LEFT INTO D MANGOSUTHU HIGHWAY DUTHERN FREEWAY), SDOWNE ROAD, RIGHT DAD, LEFT INTO SOUTH
12.26	CORNER	R OF NGQWELE ROAD ANI	D UKHOZI ROAD UMLAZI STATION - CLAIR	WOOD.
	INTO ROA		ROAD AND UKHOZI ROAD (UMLAZI STATIO ELANE ROAD INTO MUGABE ROAD, RIGHT	
	ROAD NO LOAD AN PENDLEE) 1103, LEFT INTO ROAD N D LOAD. INTO MANGOSU 3URY ROAD, RIGHT INTO I ONCLAIR ROAD, RIGHT IN	COAD, LEFT INTO MUGABE ROAD INTO SIM IO 1103, LEFT INTO ROAD 1204 AND PROC THU HIGHWAY, LEFT INTO OLD SOUTH CO LEICHESTER ROAD, LEFT INTO KENYON H ITO WOOD ROAD, INTO ROLAND CHAMPAI	EED TO EZINDONGENI OFF AST ROAD, LEFT INTO IOWDEN ROAD, RIGHT

	transport Department: Transport Province of KwaZulu-Natal	GAZETTE LGKZNG74-2018-JAN REGION: ALL
12.27	. CORNER OF NGQWELE ROAD AND UKHOZI ROAD UMLAZI S	STATION, SPRINGFIELD PARK.
	FROM THE CORNER OF NGWELE ROAD AND UKHOZI ROAD (ROAD, RIGHT INTO MANGOSUTHU HIGHWAY, LEFT INTO JOS INTO ROAD 1103, RIGHT INTO MANGOSUTHU HIGHWAY AND AND LOAD PROCEED FROM MANGOSUTHU HIGHWAY INTO A (M21) TO SPRINGFIELD INDUSTERIAL AREA, DROPPING OFF DESIGNATED TAXI STOPS AND TURN LEFT INTO SEACOW LA LAKE TO INANDA ROAD (M21) AT ROCHDALE PARK INTERSE LEFT ONTO N2 AND RETURN TO UMLAZI ALONG THE SAME F CONDITIONS: NO PASSENGER MAY BE PICKED UP AT SPRIN AND SEACOW LAKE ROAD OTHER THAN THOSE DESTINED F	SIAH DLAMINI ROÁD, INTO ROAD 1102, LEFT PROCEED TO EZINDONGENI, OFFLOAD ANS ALONG N2, RIGHT INTO INANDA ROAD PASSENGERS AND PICKING UP AT AKE ROAD AND RETURN ALONG SEACOW CTION TURN RIGHT INTO INANDA ROAD, ROUTE IN REVERSE. GFIELD PARK OR ALONG INANDA ROAD FOR UMLAZI.
12.28	CORNER OF NGQWELE ROAD AND UKHOZI ROAD UMLAZI S	TATION? DURBAN (ALTERNATIVE).
	FROM THE CORNER OF NGWELE ROAD AND UKHOZI ROAD ROAD LEFT INTO MANGOSUTHU HIGHWAY RIGHTR INTO RO ROAD NO 1204 AND PROCEED TO EZINDONGENI OFF LOAD HIGHWAY INTO M4 INTO WEST STREET RIGHT INTO TO POIN RIGHT INTO SHEPTONE STREET, LEFT INTO PINE STREET TO TAXI RANK, LOAD AND RETURN IN REVERSE.	ÀD 1403, INTO ROÁD 1203, RIGHT INTO AND LOAD LEFT INTO MANGOSUTHU IT ROAD, RIGHT INTO BAY TERRACE, O PINE STREET OR UNIVERSITY AVENUE
12.29	CORNER OF NGQWELE ROAD AND UKHOZI ROAD UMLAZI S	TATION - WESTMEAD(PINETOWN).
	FROM THE CORNER OF NGWELE ROAD AND UKHOZI ROAD (INTO ROAD 1103, LEFT INTO ROAD 1024 AND PROCEED TO E FREEWAY, N3 (WESTERN FREEWAY), RIGHT INTO RICHMON RIGHT INTO ALBERT ROAD, LEFT INTO ALEXANDRA ROAD, L GILLITS ROAD, LEFT INTO RICHMOND ROAD, INTO OLD MAIN RIGHT INTO HILL STREET AND PROCEED TO TAXI RANK AND ALONG THE SAME ROUTE IN REVERSE	ZINDONGENI OFFLOAD AND LOAD. N2 D ROAD, LEFT INTO WESTMEAD ROAD, EFT INTO TRAFFORD ROAD, RIGHT INTO I ROAD, RIGHT INTO CROMPTON STREET,
12.30	CORNER OF NGQWELE ROAD AND UKHOZI ROAD UMLAZI S	TATION – PINETOWN.
	FROM THE CORNER OF NGWELE ROAD AND UKHOZI ROAD LEFT INTO MAGOSUTHU HIGHWAY AND PROCEED TO CORN HIGHWAY(EZINDONGENI) OFF LOAD AND LOAD, MANGOSUT FREEWAY), M13, LEFT INTO EDEN ROAD OFF RAMP, RIGHT I MAIN ROAD, RIGHT INTO ESCOM ROAD, LEFT INTO SHEPSTO RIGHT INTO HILL STREET AND PROCEED TO TAXI RANK AND REVERSE.	ER OF ROAD 1202 AND MANGOSUTHU HU HIGHWAY, N2 FREEWAY, N3 (WESTERN NTO STAPLETON ROAD, LEFT INTO OLD ONE ROAD, RIGHT INTO CROMPTON ROAD,
12.31	CORNER OF NGQWELE ROAD AND UKHOZI ROAD UMLAZI S	TATION - ALTERNATIVE PINETOWN.
	FROM CORNER OF NGQWELE ROAD ND UKHOZI ROAD (UML INTO MANGOSUTHU HIGHWAY, LEFT INTO JASIAH DLAMINI I INTO ROAD 108075 AND RETURN, LEFT INTO MPEVU ROAD, I SINQANDU ROAD AND RETURN ALONG ISINQANDU ROAD IN MPEVU ROAD, RIGHT INTO ROAD 1002, LEFT INTO ROAD 110 AND PROCEED TO EZINDONGENI, OFFLOAD AND LOAD, N2 F LEFT EDEN ROAD OFF RAMP, RIGHT INTO STAPLETON ROAD CROMPTON STREET, RIGHT INTO HILL STREET AND PROCEI ALONG THE SAME ROUTE IN REVERSE.	ROAD, RIGHT INTO MPEVU ROAD, LEFT LEFT INTO SOQALABA AVENUE INTO TO SOQALABA AVENUE, RIGHT INTO I3, RIGHT INTO MANGOSUTHU HIGHWAY REEWAY, N3(WESTERN FREEWAY), M13, D, LEFT INTO OLD MAIN ROAD, LEFT INTO
12.32	CORNER OF NGQWELE ROAD AND UKHOZI ROAD UMLAZI ST	TATION - EMAWELENI.
	FROM CORNER OF NGQWELE ROAD AND UKHOZI ROAD (UM LEFT INTO ROAD 804 INTO ZIHLAHLA ROAD RIGHT INTO UKH HIGHWAY AND PROCEED TO CORNER OF ROAD 1202 AND M OFF LOAD AND LOAD TURN LEFT INTO ROAD NO 2003 AND F UMLAZI STATION ALONG OF THE ROUTES BELOW.	IOZI ROAD LEFT INTO MANGOSUTHU IANGOSUTHU HIGHWAY (EZINDONGENI)

		transport			GAZETTE
22		Department:			LGKZNG74-2018-JAN
	ALLANE SALATE	Transport Province of KwaZulu-Nat	al		REGION: ALL
12.33	CORNER	OF NGQWELE ROAD AND	UKHOZI ROAD UMLAZI ST	ATION - EZIMBUZ	ZINI.
	RIGHT IN INTO ROA AND LOA REUNION	TO MANGOSUTHU HIGHW AD NO 1103 RIGHT INTO M D TURN RIGHT INTO VENI	ROAD AND UKHOZI ROAD (AY LEFT INTO JOSAIH DLA ANGOSUTHU HIGHWAY A YENI ROAD INTO ROAD N PASSENGERS AND RETUR IMBUZINI TAXI RANK.	AMINI ROAD, INTÓ ND PROCEED TO O 12 INTO OLD SC	ROAD NO 1102 LEFT EZINDONGENI OFF LOAD DUTH COAST ROAD TO
12.34	CORNER	OF NGQWELE ROAD AND	UKHOZI ROAD UMLAZI ST	ATION - EMSHIYE	NI HOSPITAL.
	TURN LEI MANGOS TO MSHI	FT INTO MANGOSUTHU H UTHU HIGHWAY (EZINDO	ROAD AND UKHOZI ROAD (GHWAY AND PROCEED TO NGENI) OFF LOAD AND LO G OFF AND PICKING UP PA TE BELOW.	D CORNER OF RÓ ADTURN LEFT INT	AD NO 1202 AND TO THE ROAD LEADING
12.35	CORNER	OF NGQWELE ROAD AND	UKHOZI ROAD UMLAZI ST	ATION - DALTON	ROAD TAXI RANK.
	ROAD LE 1403, LEF EZINDON FREEWA DRIVE, IN TO DALTO	FT INTO MANGOSUTHU H T INTO PHILA NDWANDW GENI OFF LOAD AND LOA Y) LEFT INTO EDWIN SWA ITO UMBILO ROAD, GALE ON TAXI RANK ALTERNAT ORE ROAD INTO WILLAMS	ROAD AND UKHOZI ROAD IGHWAY, RIGHT INOT ROA E ROAD, LEFT INTO MANG D, LEFT INTO MANGOSUTI LES OFF RAMP, INTO SOU STREET, MOORE ROAD, R IVELY SOUTH COAST ROA 5 ROAD/SYDNEY ROAD TO	D 1204, LEFT INT OSUTHU HIGHWA HU HIGHWAY INT TH COAST ROAD IGHT INTO SYNEY D, WISLEY ROAD,	D ROAD 1203, INTO ROAD AY AND PROCEED TO D M4(SOUTHERN INTO EDWIN SWALES VC / ROAD/WILLIAMS ROAD
12.36	.CORNER	OF NGQWELE ROAD ANI) UKHOZI ROAD UMLAZI S	TATION - BLUFF.	
	LEFT INTO INTO SOL M4(SOUT LEFT INTO ROAD, LE COAST R TO THE S PASSENC	O MANGOSUTHU HIGHWA OMON MAHLANGU ROAD HERN FREEWAY), HIMALA O TARA ROAD, INTO GRA FT INTO LIGHT HOUSE R OAD, LEFT INTO SOUTH (TARING POINT AS PER F GERS ALONG THE ROUTE	ROAD AND UKHOZI ROAD (Y,LEFT INTO ROAD NO 40 , LEFT INTO MANGOSUTHI YS OFF RAMP INTO SERV Y'S INN ROAD AND PROCE DAD, LEFT INTO BLUFF RC COAST ROAD RIGHT INTO I DRWARD ROUTE IN REVEF OTHER THEN THOSE DES	3 RIGHT INTO VEN U HIGHWAY, MAN ICES ROAD RIGH ED RIGHT INTO T, DAD (M16), AND PE MANGOSUTHU HIG RSE.CONDITION: N TINED FOR UMLA	VI YENI ROAD, RIGHT GOSUTHU HIGHWAY T INTO DURANTA ROAD, ARA ROAD INTO WESLEY ROCEED TO SOUTH GHWAY AND PROCEED NO PICKING UP OF ZI.
12.37	CORNER	OF NGQWELE ROAD ANI) UKHOZI ROAD UMLAZI S	TATION - SOUTH (COAST ROAD.
	ROAD INT MAPHUTH MAPHUTH ROAD NC MANGOS AND RET IN REVER	TO ROAD 1103,RIGHT INT HA ROAD AND RETURN A HA ROAD AND RETURN A D 1103, LEFT INTO ROAD N UTHU HIGHWAY, OLD SO URN ALONG SOUTH COA RSE. TION: NO PICKING UP OF	ROAD AND UKHOZI ROAD D MABHUDA ROAD, LEFT II LONG MAPHUTHA ROAD, L LONG NAPHUTHA ROAD, R IO 1204 AND PROCEED TO JTH COAST ROAD, SOUTH ST ROAD, RIGHT INTO MAN PASSENGERS WITHIN THE ING SOUTH COAST ROAD.	NTO MQANGALA F EFT INTO MQANG IGHT INTO MABHI EZINDONGENI OI COAST ROAD, RI IGOSUTHU HIGHV	ŔOAD, RIGHT INTO GALA ROAD, RIGHT INTO UDA ROAD, RIGHT INTO FFLOAD AND LOAD INTO IGHT INTO SIRDAR ROAD WAY TO UMLAZI,RETURN

		S	transport Department: Transport Province of KwaZulu-Natal			GAZETTE LGKZNG74-2018-JAN REGION: ALL
1)	Applicat	ion I	Number: APP0096156	2)	Gazette Number: LGP	KZNG74-2018-JAN
3)	ID NO. 7	1071	- NDLOVU 55351089 DASSENHOEK TAXI ASSOCIATION	4)	Applicant Address: 06 CORONA PLACE MARRIANHILL PINETOWN KWA-ZULU NATAL 3610	
5)			ence Holder: NOT APPLICABLE APPLICABLE	6)	Existing Licence Hold NOT APPLICABLE	der Address:
7)	Type of a	appl	ication: NEW OPERATING LICENCE	8)	Operating Licence N	umber: NOTAVAILABLE
9)	Vehicle [·]	Гурє	: MIDIBUS	10)	1 X 17-35 (SEATED) +	0 (STANDING)
11)	Region:	DUF	BAN WEST			
12.1	TURN	I LEI	SSENHOEK TAXI RANK LEFT TO MILKY FT TO M34, TURN RIGHT TO KLAARWAT OSS ROAD, LEFT INTO RK KHAN CIRCL	ER ROAD	, RIGHT INTO WIGGIN	
12.2	RICH RAMI THEN UNIV FROM ROAL ALON	MON P TO I RIG ERS // RA D TH IG N	SSENHOEK TAXI RANK INTO MILKY WA ID ROAD M1 WHICH BECOMES RICHMO WARDS DURBAN, PROCEED ALONG OL GHT INTO MARKET ROAD AND RIGHT AC ITY AVENUE RANK NO.98 INK NO.98 UNIVERSITY AVENUE TURN F EN INTO CANON GATE ROAD AND PRO 3 FREE WAY AND TURN LEFT INTO RIC JRN RIGHT ONTO MILKY WAY THEN THE	DND ROAL D DUTCH GAIN INTO RIGHT INT CEED ON HMOND F	D, TURN RIGHT ONTO HROAD WHICH BECO D SERVICE ROAD THE TO LANCERS ROAD AI ITO THE N3 FREE WA' ROAD M1 WHICH BECO	THE N3 FREE WAY MES ALICE STREET IN PROCEED TO ND RIGHT INTO ALIWAL Y RAMP, PROCEED OMES OLD RICHMOND
12.3	CONI 1. PA STOF 2. ON N3, U 3. ON MILK 4. EN PERM 5. WI ROU ⁻ DOW BE SI 6. AT ACCO	DITIC SSE S, V I INB NTIL I THE Y WA TRY AISS THO I E A JPPI RAN DMM	DNS: NGERS MAY BE PICKED UP AND/OR SE VHICH EXCLUDE BUS STOPS. OUND TRIP TO DURBAN, NO PASSENG . REACHING UNIVERSITY AVENUE TAXI E RETURN TRIP TO DASSENHOEK, NO F	T DOWN ERS MAY RANK. PASSENG IS NOT P HICH MUS MENT WIT OF ACT D PERMI REET, ON	ONLY AT DESIGNATE BE PICKED UP END F ERS MAY BE SET DO ERMITTED WITHOUT ST BE SUPPLIED TO T H OTHER OPERATOR 22 OF 2000, THE PICK TTED. A COPY OF SUG	D TAXI RANKS OR TAXI ROUTE FROM ENTERING WN UNTIL REACHING THE WRITTEN HE BOARD. IS ON A COMMON KING UP OR SETTING CH AGREEMENT MUST CAN BE
12.4	-		ASSENHOEK TO POINT WITHIN PROVIN ENGERS EN ROUTE.	CE OF KZ	N ONLY.NO PICKING	UP OR SETTING DOWN
12.5	FRO BECO LEFT RETU FRO	M: E DME: INT(JRN. M: V	IOEK TO WESTMEAD VIA MARIANRIDGE DASSENHOEK TAXI RANK PROCEED AL S RICHMOND ROAD, TURN LEFT INTO S O GILITS ROAD AND LEFT INTO WESTM VESTMEAD TAXI STOP TURN RIGHT INT ECOMES M1, TURN RIGHT INTO MILKY V	ONG MUL SWANFIEL IEAD TAX	KY AND TURN LEFT II D ROAD, LEFT INTO A I STOP. FIELD ROAD, RIGHT II	NTO M1 WHICH AUBREY ROAD THEN NTO RICHMOND ROAD,

		transport Department: Transport Province of KwaZulu-Natal		GAZETTE LGKZNG74-2018-JAN REGION: ALL
12.6	FROM DA	ND ROAD M1 WHICH BECOM	RN LEFT INTO MILKY WAY, PROCEED IES RICHMOND ROAD THEN TURN LE	EFT INTO GLENUEGIE ROAD,
	ROAD, RI	GHT INTO ESCOMBE ROAD Y SHOPPING CENTRE.	LEFT INTO CROMPTON STREET, TU AND LEFT INTO CHELSEA AVENUE A	
	RIGHT IN AND TUR PINETOV	TO ESCOMBE ROAD, LEFT	CK UP POINT TURN RIGHT INTO CHE NTO SHEPSTONE ROAD AND RIGHT DAD THEN LEFT INTO ANDERSON ST AIN ROAD WHICH BECOME RICHMOI	INTO CROMPTON PROCEED
12.7	RIGHT TC RIGHT TC NO: R108 TO THE M CHILD AT AND PICH FOR 3.5K TURN LE PROCEE AREA. A	D PICK UP 1ST CHILD AT NC D PICK UP 2ND CHILD AT NC D SECTION 7. TAKE A BENE MAIN ROAD AND TURN RIGH NO: R 958 SECTION 7 SAM (THE LAST CHILD AT NO: 93 (M TURN LEFT TO JOIN SHO FT TO DROP 4 CHILDREN A D WITH ROAD, TURN RIGHT (T 14HOO PICK CHILDREN A	TION 5 AT 05H45 TURNS RIGHT JOIN : 2275 MEISIESKRAAL, PROCEED WIT D: R1066 SECTION 7. THEN TURN LEF D AND PICK UP 1 CHILD AT NO: R817 3 T TO PICK UP 3 CHILDREN AT NO: R8 E STREET. PROCEED WITH THE ROAD B6 ON THE LEFT SIDE OF THE ROAD. PRITE- HOSPITAL ROAD, PROCEED V T SIPHENI SENIOR PRIMARY SCHOOI TO 4 CHILDREN AT VUMELANI PRIMA T VUMELANI PRIMARY SCHOOL, BAC RIMARY SCHOOL, BACK TO THEIR HO	TH ROAD FOR 0,5 KM TURN FT TO PICK UP 2 CHILDREN AT SECTION 7 THEN DRIVE BACK 963 SECTION 7 AND PICK UP 1 ID BACK TO THE MAIN ROAD PROCEED WITH THE ROAD WITH THE ROAD FOR 4 KM, L DROP OFF AREA AND ARY SCHOOL DROP OFF CK THE SAME ROUTE TO PICK

		transport Department: Transport Province of KwaZulu-Natal		GAZETTE LGKZNG74-2018-JAN REGION: ALL
1)	Ар	pplication Number: APP0096157	2)	Gazette Number: LGKZNG74-2018-JAN
3)	١D	pplicant: MM NGONGOMA NO. 5503150791083 ssociation: NOT AVAILABLE	4)	Applicant Address: BOX 500 CATO RIDGE KWAZULU NATAL 3680
5)	Ex ID	xisting Licence Holder: NOT APPLICABLE NO. NOT APPLICABLE	6)	Existing Licence Holder Address: NOT APPLICABLE
7)	Ту	ype of application: NEW OPERATING LICENCE	8)	Operating Licence Number: NOTAVAILABLE
9)	Ve	ehicle Type: OTHER	10)	1 X 0 (SEATED)
11)	Re	egion: UMGUNGUNDLOVU		
12.	1	SCHOLARS AND THEIR PERSONAL EFFECTS: ROUTE TO AND FROM SCHOOL THE ROUTE STARTS FROM 20 MZOMUNYE ROAD THEN PROCEED TO MAKHANDA ROAD AND PICK PICK UP 6 KIDS THEN TURN RIGHT TO MZOMUNY NOMFINHLELA SCHOOL TO DROP OFF KIDS.	UP 4 KI	DS THEN RIGHT TO SIHONQANE ROAD, AND

			transport Department: Transport Province of KwaZulu-Natal		GAZETTE LGKZNG74-2018-JAN REGION: ALL	
1)	Ар	plication N	Number: APP0096159	2)	Gazette Number: LGKZNG74-2018-JAN	
3)	ID As	plicant: To NO. 39121 sociation: VNERS AS	95301083 CLERMONT AND KWADABEKA TAXI	4)	Applicant Address: 1185 SOLLY STREET CLERNAVILLE KWAZULU NATAL	
					3610	
5)			nce Holder: NOT APPLICABLE APPLICABLE	6)	Existing Licence Holder Address: NOT APPLICABLE	
7)	Ту	pe of appli	cation: NEW OPERATING LICENCE	8)	Operating Licence Number: LKNKZN0112616	
9)	Ve	hicle Type	: MINIBUS	10)	1 X 13 (SEATED) + 0 (STANDING)	
11)	Re	gion: DUR	BAN WEST			
12.1		From Kwa Dinkelmar turn right i into Russe Warwick A	ka A to Durban -dabeka A Taxi Rank, passing KK Hostel turn n Road, joining Otto Volek Road,join Stapleton nto Grey Street turn left into West Street, turn l Street, turn left into Leopold Street, to City m venue and return with Warwick Avenue turn le e in the opposite direction and proceed to Kwa	Road, left into arket, eft into	, join M13, join N3 turn right into Western Freeway, o Aliwal Street, turn left into Pine Street, turn right University Avenue turn right into Rank No. 231 Cannongate Road along N3 off ramp and using the	
12.2		Route 8 A Clermont to Durban and return From Clermont Taxi Rank turn right into Clermont Road, join Posselt Road,turn left into Otto Volek Road Join Stapleton Road, turn right into M13 join N3,Western Free Way, turn right into Grey Street,turn left into West Street,turn left into Aliwal Street,turn left into Pine Street,turn right into Russel Street, turn left into Leopold Street, join Market Street,University Avenue turn right into Rank No.231 Warwick Avenue and return with Warwick Avenue,turn left into Cannongate Road onto N3 off Ramp and use same route to Clermont Taxi Rank.				
12.3		Route 9 A Clermont to Pinetown and return From Clermont Taxi Rank turn right into Clermont Road join Posselt Road join Shepstone Road,turn right into Crompton Street,turn right into Union Lane, turn left into Glenugie Road join Moodie Street,turn right into Hill Street into Hill Street Taxi Rank ans return with Hill Street turn left into Moodie Street join Glenugie Road,turn right into Lauth Street,turn left into Crompton Street,turn left into shepstone Road join Posselt Road join Clermont Road turn right into North Road to Clermont Taxi Rank				
12.4		From Clern Crompton Richmond Taxi Stop (ii) Clermo From Clern Crompton Clermont (iii) Clermo From Clern Crompton Richmond	It to Westmead and return mont Taxi Rank turn into Clermont Road join P Street,turn right into Laught Street,turn left into Road,turn right into Trafford Road join Goodw and return along the same route to Clermont T int to Westmead/Metrofile and Return mont Taxi Rank turn right into Clermont Road j Street, turn right into Lauth Street,turn left into Road,turn right into Trafford Road join Hillclim Taxi Rank along the same route. Ont to Westmead/bakery and return mont Taxi Rank turn right into Clermont Road j Street,turn right into Lauth Street,turn left into Road,turn right into Lauth Street,turn left into Road,turn right into Alexander Road,turn left into Road,turn right into Alexander Road to a designated	o Gleni rood R Taxi Ra join Pc Glenu b Roa join Pc Glenu o Malo	Augie Road,turn left into Old Main Road,join Road,turn left into Mahogany Road a to a designated ank. Desselt Road join Shepstone Road,turn right into ugie Road,turn right into Old Main Road join ad to Monza to a designated Taxi Stop and return to Desselt Road Shepstone Road,turn right into	

	transport Department: Transport Province of KwaZulu-Natal	GAZETTE LGKZNG74-2018-JAN REGION: ALL
12.5	ROUTE 1A KWA-DABEKA A TO PINETOWN AND RETURN From Kwa- Dabeka A Taxi Rank, passing KK Hostel turn left into North Road, turn le Dinkelman Road, turn right into Shepstone road, turn right into Crompton Street, turn left into Glenugie Road joining Moodie Street, turn left into Hill Street, into Hill Street Street, turn left into Moodie Street join Glenugie Road turn right into Lauth Street, tur turn left into Shepstone Road turn right into Dinkelman road turn left into North Road "A" Taxi Rank	right into Union Lane, Turn Taxi Rank and return with Hill n left into Crompton Street,
12.6	ROUTE 3 A KWA-DABEKA D TO PINETOWN From Kwa Dabeka, D Taxi Rank, passing Kwa- Dabeka Clinic turn right into North Re join Dinkelman Road, turn right into Shepstone Road, turn right into Crompton Street turn left into Glenugie Road join Moodie Street, turn right into Hill Street, into Hill Tax Street, turn left into Moodie Street join Glenugie road, turn right into Lauth Street, turn turn left into Shepstone Road, Turn right into Dinkelman road, turn left into 1st avenu proceed to Kwa Dabeka "D" Taxi Rank.	t, turn right into Union Lane, i Rank and return with Hill n left into Crompton Street,
12.7	ROUTE 4 A KWA-DABEKA D TO DURBAN AND RETURN From Kwa Dabeka D Taxi Rang, passing Kwa-Dabeka clinic turn right into North Roa join Dinkleman Road, join Otto Volek Road, join Stapleton Road, turn left to M13, joir right into Grey Street, turn left into West Street, turn left into Aliwal Street, turn left int Russel Street, turn left into Leopold Street, turn right into City Market, University Ave 231 Warwick Avenue and return with Warwick Avenue, turn left into Cannongate Roa using the same route in the opposite direction and proceed to Kwa Dabeka "D" Taxi	n N3, Western Free Way, turn to Pine Street, turn right into nue, turn right into Rank No. ad along N3 Off Ramp and
12.8	ROUTE 5A KK HOSTEL TO DURBAN AND RETURN From KK Taxi Rank turn left into North Road, turn right into 12th Street join Dinkelma join Stapleton Road, turn right into M13 join N3, turn right into Western Freeway, turr left into West Street, turn left into Ailwal Street, turn left into Pine Street, turn right into Leopold Street, to City Market, University Avenue, turn right into Rank No. 231/ Warw Warwick Avenue turning left into Cannongate Road along N3 Off Ramp and using th KK Hostel Taxi Rank	n right into Grey Street, turn o Russel Street, turn left into wick Avenue and return with
12.9	ROUTE6 A KK HOSTEL TO PINETOWN From KK Rank turn left into North Road, turn right into 12th Street, join Dinkelman ro Road, turn right into Crompton Street, turn right into Union Lane, turn left into Glenug turn left into Hill Street into Hill Street Taxi Rank and return with Hill Street, turn left into Glenugie road, turn right into Lauth Street, turn left into Crompton Street, turn left into into Dinkelman road, turn right into 1st Avenue, turn left into North Road, turn right into	gie road, join Moodie Street, hto Moodie Street, join o Shepstone Road, turn right



transport

Department: Transport **Province of KwaZulu-Natal**

GAZETTE LGKZNG74-2018-JAN

REGION: ALL

12.10 ROUTE 7 A

(i) KK HOSTEL TO WESTMEAD/ MOTALA FARM AND RETURN From KK Taxi Rank turn left into North Road, turn right into 12th Street, join Dinkelman Road, turn right into Shepstone Road, turn left into Crompton Street, turn right into Lauth Street, turn left into Glenugie Road, turn right into Old Main Road, Richmond Road, turn right into Trafford Street, join Goodwood Road, turn left into Mahogany road to a designated taxi stop and return along the same route to KK Taxi Rank.

(ii) KK TO WESTMEAD/ METROFILE AND RETURN

From KK Taxi Rank turn left into North Road, turn right into 12th Street join Dinkelman Road, turn right into Shepstone Road, turn right into Crompton Street, turn right into Laught Street, turn left into Glenugie Road, turn right into Old Main Road, Richmond Road, turn right into Trafford Street join Hillclimb Road, to Monza Road to a designated taxi stop, and return along the same route to KK Taxi Rank.

(iii) KK TO WESTMEAD/BAKERY AND RETURN

From KK Taxi Rank turn left into North Road, turn right into 3rd Avenue join Dinkelman Road, turn right into Shepstone Road, turn right into Crompton Street, turn right into Laught Road, turn left into Glenugie Road, turn right into Old Main Road, Richmond Road, turn right into Alexander Road, turn left into Malcom Road, turn right into Circuit Road, turn right into Clark Road, turn left unto Alexander Road to a designated taxi stop, and return along the same route to KK Taxi Rank.

		transport Department: Transport Province of KwaZulu-Natal			GAZETTE LGKZNG74-2018-JAN REGION: ALL
1)	Application I	Number: APP0096165	2)	Gazette Number: LG	KZNG74-2018-JAN
	Applicant: M D NO. 63040 Association:	R DLAMINI 175898080 GREYTOWN TAXI ASSOCIATION	4)	Applicant Address: PO BOX 1603 GREYTOWN KWAZULU-NATAL	
				3250	
		ence Holder: NOT APPLICABLE APPLICABLE	6)	Existing Licence Hol NOT APPLICABLE	der Address:
7)	Type of appl	ication: NEW OPERATING LICENCE	8)	Operating Licence N	umber: LKNKZN0116274
9) '	Vehicle Type	: MINIBUS	10)	1 X 22 (SEATED) + 0	(STANDING)
11)	Region: UMZ	ZINYATHI			
12.1	1. GREYT	OWN TO DURBAN			
	RETURN DESCRIP to Pinetow M.13, join right agair	PROVED TAXI RANK IN GREYTOWN TO AF TO GREYTOWN, SARGEANT STREET TION: From taxi rank in Greytown, proceed alo <i>n</i> , join City M.31, jump the robot, offloading pa N3, proceed along to Alice Rank No.22, offloa to join N3 to Greytown, Sargeant Street rank.	ong R3 isseng ding a	33, turn left M20 Pietern ers, continue, turn right	naritzburg, turn left to M13A to Leopold Street, turn left
12.2	2. GREY	TOWN TO ESTCOURT			
	FROM AP	PROVED TAXI RANK IN GREYTOWN TO AF	PRO\	ED TAXI RANK IN ES	TCOURT
	DESCRIPTION : From taxi rank in Greytown, Bell Street, turn left into Durban Street, proceed along, offloading and loading passengers along the route, turn right into R103 road, pass Mooi-River, offloading and loading along to R103, continue to Estcourt, join Lorm Street, turn right to Drummon Street, turn right to Connor Street, turn left into Alexandra Street, into rank, offloading and loading passengers, return the same route to Greytown, Sargear Street taxi rank				
12.3	3. GREY	TOWN TO PIETERMARITZBURG			
	APPROVE	ED TAXI RANK IN GREYTOWN TO APPROVI	ED TA	XI RANK IN PIETERM	ARITZBURG
	pass Seve the R33 to Taxi Rank	TION: Proceed along Sargeant Street, turn left on Oaks, loading and offloading passengers on Pietermaritzburg, join Church Street to Marke , Dorpspruit K.P. C0033, loading of passenger Sargeant Street Taxi Rank	ily, cor t Squa	ntinue to Mpolweni, offlo are, offloading passenge	bading only, continue along ers, return to Masukwana
12.4	4. GREYT	OWN TO DALTON			
	APPROVE	ED TAXI RANK IN GREYTOWN TO APPROVE	ED TA	XI RANK IN DALTON	
	proceed a R614 to D	TION: From taxi rank in Greytown, proceed alo long the route, join R33, pass Seven Oaks, alo alton taxi rank, offloading and loading passeng rs only, return to R33 to Greytown, Sargeant S	ong R3 gers, re	3, turn left into Dalton 6 eturn to R614 to New H	3, join R614, turn right to



Department: Transport Province of KwaZulu-Natal



REGION: ALL

12.5 7.GREYTONW TO KRANSKOP

APPROVED TAXI RANK IN GREYTOWN TO APPROVED TAXI RANK IN KRANSKOP AND RETURN

DESCRIPTION: From taxi rank in Greytown, Bell Street, turn right into Durban Street, proceed along to R74, pass Ahrens, offloading and loading passengers, continue along with R74, turn left again to Kranskop taxi rank, offloading and loading passengers, return with the same route to Sargeant Street taxi rank

		transport Department: Transport Province of KwaZulu-Natal		GAZETTE LGKZNG74-2018-JAN REGION: ALL
1)	Application N	lumber: APP0096167	2)	Gazette Number: LGKZNG74-2018-JAN
3)	Applicant: M ID NO. 63040 Association:		4)	Applicant Address: PO BOX 1603 GREYTOWN KWAZULU-NATAL
				3250
5)	Existing Lice	nce Holder: NOT APPLICABLE APPLICABLE	6)	Existing Licence Holder Address: NOT APPLICABLE
7)	Type of appli	cation: NEW OPERATING LICENCE	8)	Operating Licence Number: LGKZN0203000231
9)	Vehicle Type	: MINIBUS	10)	1 X 15 (SEATED) + 0 (STANDING)
11)	Region: UMZ	INYATHI		
12.1	ESTCOUF DESCRIP PROCEEL R103 ROA ESTCOUF STREET,	RT TION : FROM TAXI RANK IN GREYTOWN, D ALONG, OFFLOADING AND LOADING P AD, PASS MOOI-RIVER, OFFLOADING AN	BELL S ASSEN(D LOAD D DRUMI INTO RA	MON STREET, TURN RIGHT TO CONNOR ANK, OFFLOADING AND LOADING
12.2	IN PIETEF DESCRIP ALONG TI ONLY, CC PIETERM RETURN	RMARITZBURG. TION: PROCEED ALONG SARGEANT STF HE ROUTE TO JOIN R33, PASS SEVEN O. INTINUE TO MPOLWENI, OFFLOADING O ARITZBURG, JOIN CHURCH STREET TO TO MASUKWANA TAXI RANK, DORPSPRI	REET, TU AKS, LC NLY, CO MARKE ⁻ JIT K.P.	ANK IN GREYTOWN TO APPROVED TAXI RANK JRN LEFT TO SHEPSTONE STRET, PROCEED DADING AND OFFLOADING PASSENGERS DNTINUE ALONG THE R33 TO T SQUARE, OFFLOADING PASSENGERS, C0033, LOADING OF PASSENGERS, RETURN TO GREYTOWN, SARGEANT STREET TAXI
12.3	DESCRIP INTO SHE TURN LEF AND LOAI	TION: FROM TAXI RANK IN GREYTOWN, PSTONE STREET, PROCEED ALONG TH FT INTO DALTON 63, JOIN R614, TURN RI	PROCE E ROUT GHT TC O NEW	TOWN TO APPROVED TAXI RANK IN DALTON ED ALONG SARGEANT STREET, TURN LEFT E, JOIN R33, PASS SEVEN OAKS, ALONG R33, 0 R614 TO DALTON TAXI RANK, OFFLOADING HANOVER, OFFLOADING PASSENGERS ONLY, XI RANK.
12.4	ALONG T		NG AND	IGHT INTO DURBAN STREET, PROCEED) LOADING PASSENGERS IN STANGER TAXI ROUTE

		transport Department: Transport Province of KwaZulu-Nata	ıl	GAZETTE LGKZNG74-2018-JAN REGION: ALL
12.5	TO R74, C ALONG TO STREET, A	ONTINUE TO MUDEN P12- D JOIN R103, ALONG R103 ALONG TO KING GEORGE	ELL STREET, TURN LEFT TO DURE 1, ALONG TO WEENEN R12-2, ALO , JOIN N3, CONTINUE ALONG N3, J TAXI RANK NO.25B, KING GEORGE NGERS, RETURN WITH SAME ROL	ONG TO COLÉNSO 12-3, CONTINUE IOIN M2, TURN RIGHT TO BREE E STREET, JOHANNESBURG,
	FROM TAX TURN LEF NEWCAST CONTINUE JOHANNE FROM TA STREET, A	T TO R33 CONTINUE ALO FLE ALONG TO R26 PASSE E TO JOIN M2 AND TURN F SBURG, OFFLOADING AN XI RANK IN GREYTOWN, F ALONG THE ROUTE, TO JO , OFFLOADING AND LOAD	ELL STREET TURN RIGHT TO DUR NG POMEROY, DUNDEE PROCEED D STANDERTON AND HEILBURG A RIGHT TO BREE STREET ALONG TO D LOADING PASSENGERS RETURI PROCEED ALONG SERGEANT STRE DIN R33, ALONG TRAVELING TO R3 ING, RETURN TO SARGEANT STRE	ALONG TO R26 AND JOIN N3 AND O KING GEORGE STREET, N WITH THE SAME R EET, TURN LEFT TO SHEPSTONE 33 AND TURN RIGHT TO PHAZIWE
	ALONG TO	O R74, PASS WELGEGIND,	ELL STREET, TURN RIGHT INTO D TURN RIGHT TO D77, CONTINUE OWN TAXI RANK WITH SAME ROU	TO ENTEMBISWENI, OFFLOADING
12.6	LEFT TO N CONTINUE RANK NO.	M13A TO PINETOWN, JOIN E, TURN RIGHT TO LEOPO .22, OFFLOADING AND LO	ROCEED ALONG R33, TURN LEFT CITY M.31, JUMP THE ROBOT, OF DLD STREET, TURN LEFT M.13, JOII ADING PASSENGERS, TURN RIGH SERGEANT STREET RANK.	FLOADING PASSENGERS, N N3, PROCEED ALONG TO ALICE

		transport Department: Transport Province of KwaZulu-Natal		GAZETTE LGKZNG74-2018-JAN REGION: ALL
1)	Application I	Number: APP0096168	2)	Gazette Number: LGKZNG74-2018-JAN
3)	ID NO. 76111	CLERMONT AND KWADABEKA TAXI	4)	Applicant Address: P O BOX 576 NEWGERMANY KWAZULU NATAL 3620
5)	Existing Lice ID NO. 57020	ence Holder: NT WANDA 45793086	6)	Existing Licence Holder Address: P O BOX 400 CLERMONT KWAZULU NATAL 3610
7)	Type of appl	ication: NORMAL TRANSFER	8)	Operating Licence Number: LGKZN1503001532
9)	Vehicle Type	: MINIBUS	10)	1 X 15 (SEATED) + 0 (STANDING)
11)	Region: DUR	BAN WEST		
12.1	STREET STREET TURN LEI LEFT INT CROMPT RIGHT IN	JOIN DINKELMAN ROAD TURN RIGHT INTO FURN RIGHT INTO UNION LANE TURN LEF ET INTO HILL STREET INTO HILL STREET O MOODIE STREET JOIN GLENUGIE ROAL ON STREET TURN LEFT INTO SHEPSTONI TO 1ST AVENUE TURN LEFT INTO NORTH	D SHEF T INTO TAXI R D TURN E ROAI I ROAD	INTO NORTH ROAD TURN RIGHT INTO 12TH PSTONE ROAD TURN RIGHT INTO CROMPTON O GLENUGIE ROAD JOIN MOODIE STREET ANK AND RETURN WITH HILL STREET TURN N RIGHT INTO LAUTH STREET TURN LEFT INTO D TURN RIGHT INTO DUNKELMAN ROAD TURN O TURN RIGHT INTO AND INTO KK TAXI RANK.
12.2	TURN RIG LEFT INTO TURN RIG GOODWC ALONG T TURN LEI INTO SHE TURN LEI INTO TRA RETURN RANK TU RIGHT IN ROAD, TU RIGHT IN TURN RIG AND RET	GHT INTO 12TH STREET, JOIN DINKELMAN O CROMPTON STREET TURN RIGHT INTO GHT INTO OLD MAIN ROAD, RICHMOND RO DOD ROAD TURN LEFT INTO MAHOGANY I HE SAME ROUTE TO KK TAXI RANK. (11) F TT INTO NORTH ROAD TURN RIGHT INTO EPSTONE ROAD TURN RIGHT INTO CROM FT INTO GLENUGIE ROAD TURN RIGHT IN FFORD STREET JOIN HILLCLIMB ROAD T ALONG THE SAME ROUTE TO KK TAXI RA RN LEFT INTO NORTH ROAD, TURN RIGHT TO SHEPSTONE ROAD TURN RIGHT INTO JRN LEFT INTO GLENUGIE ROAD, TURN R TO ALEXANDE ROAD, TURN LEFT INTO M GHT INTO CLARK ROAD TURN LEFT INTO M GHT INTO CLARK ROAD TURN LEFT INTO J URN ALONG THE SAME ROUTE TO KK TA	N ROAE LAUTH DAD TL ROAD (K TO N 12TH S PTON ITO OL O MON NNK. (11 T INTO CROM CROM CROM ALCOM ALCAM	
12.3	SHEPSTO LEFT INTO RANK AN RIGHT IN ROAD JO	O GLENUGIE ROAD JOIN MOODIE, TURN I D RETURN WITH HILL STREET TURN LEF TO LAUGHT STREET, TURN LEFT INTO CF	N STRE RIGHT T INTO ROMPT	ONT ROAD JOIN POSSELT ROAD JOIN EET, TURN RIGHT INTO UNION LANE, TURN INTO HILL STREET INTO HILL STREET TAXI MOODIE STREET JOIN GLENUGIE ROAD TURN ON STREET, TURN LEFT INTO SHEPSTONE ERMONT ROAD TURN RIGHT INTO NORTH TO



Transport



Province of KwaZulu-Natal

REGION: ALL

12.4 CLERMONT TO WESTMEAD AND RETURN FROM CLERMONT TAXI RANK TURN RIGHT INTO CLERMONT ROAD JOIN POSSELT ROAD SHEPSTONE ROAD, TURN RIGHT INTO CROMPTON STREET TURN RIGHT INTO LAUGHT STREET TURN LEFT INTO GLENUGIE ROAD, TURN LEFT INTO OLD MAIN ROAD, JOIN RICHMOND ROAD, TURN RIGHT INTO TRAFFORD ROAD JOIN GOODWOOD ROAD, TURN LEFT INTO MAHOGANY ROAD A TO A DESIGNATED TAXI STOP AND RETURN ALONG THE SAME ROUTE TO CLERMONT TAXI RANK. (II)CLERMONT TO WESTMEAD/ METROFILE AND RETURN FROM CLERMONT TAXI RANK TURN RIGHT INTO CLERMONT ROAD JOIN POSSELT ROAD JOIN SHEPSTONE ROAD TURN RIGHT INTO CROMPTON STREET TURN RIGHT INTO LAUGHT STREET TURN LEFT INTO GLENUGIE ROAD TURN RIGHT INTO OLD MAIN ROAD JOIN RICHMOND ROAD TURN RIGHT INTO TRAFFORD ROAD JOIN HILLCLIMB ROAD TO MONZA ROAD TO A DESIGNATED TAXI STOP AND RETURN TO CLERMONT TAXI RANK ALONG THE SAME ROUTE. (III) CLERMONT TO WESTMEAD/BAKERY AND RETURN FROM CLERMONT TAXI RANK TURN RIGHT INTO CLERMONT ROAD JOIN POSSELT ROAD JOIN SHEPSTONE ROAD TURN RIGHT INTO CROMPTON STREET TURN RIGHT INTO LAUGHT STREET TURN LEFT INTO GLENUGIE ROAD TURN RIGHT INTO OLD MAIN ROAD JOIN RICHMOND ROAD TURN RIGHT INTO ALEXANDER ROAD TURN LEFT TO MALCOLM ROAD TURN RIGHT INTO CIRCUIT ROAD TURN RIGHT INTO CLARK ROAD TURN LEFT INTO ALEXANDER ROAD TO A DESIGNATED TAXI STOP AND RETURN ALONG THE SAME ROUTE TO CLERMONT TAXI RANK. 12.5 CLERMONT TO DURBAN AND RETURN FROM CLERMONT TAXI RANK TURN RIGHT INTO CLERMONT ROAD, JOIN POSSELT ROAD, TURN LEFT INTO OTTO VOLEK ROAD JOIN STAPLETON ROAD, TURN RIGHT INTO M13 JOIN N3, WESTERN FREE WAY, TURN RIGHT INTO GREY STREET, TURN LEFT INTO WEST STREET, TURN LEFT INTO ALIWAL STREET, TURN LEFT INTO PINE STREET, TURN RIGHT INTO RUSSELL STREET, TURN LEFT INTO LEOPOLD STREET, JOIN MARKET STREET, UNIVERSITY AVENUE TURN RIGHT INTO RANK NO.231 WARWICK AVENUE AND RETURN WITH WARWICK AVENUE. TURN LEFT INTO CANNONGATE ROAD ONTO N3 OFF RAMP AND USE SAME ROUTE TO CLERMONT TAXI RANK. 12.6 KWA-DABEKA A TO PINETOWN AND RETURN FROM KWA-DABEKA A TAXI RANK, PASSING KK HOSTEL TURN LEFT INTO NORTH ROAD, TURN LEFT INTO 3RD AVENUE, JOINING DINKELMAN ROAD, TURN RIGHT INTO SHEPSTONE ROAD, TURN RIGHT INTO CROMPTON STREET, TURN RIGHT INTO UNION LANE, TURN LEFT INTO GLENUGIE ROAD JOINING MOODIE STREET, TURN LEFT INTO HILL STREET, INTO HILL STREET TAXI RANK AND RETURN WITH HILL STREET, TURN LEFT INTO MOODIE STREET JOIN STREET JOIN GLENUGIE ROAD TURN RIGHT INTO LAUTH STREET, TURN LEFT INTO CROMPTON STREET, TURN LEFT INTO SHEPSTONE ROAD TURN RIGHT INTO DINKELMAN ROAD TURN LEFT INTO NORTH ROAD, AND PROCEED TO KWA-DABEKA "A" TAXI RANK. 12.7 KWA-DABEKA A TO DURBAN AND RETURN FROM KWA-DABEKA A TAXI RANK, PASSING KK HOSTEL TURN LEFT INTO NORTH ROAD, TURN RIGHT INTO 3RD AVENUE JOIN DINKELMAN ROAD, JOINING OTTO VOLEK ROAD, JOIN STAPLETON ROAD, JOIN M13, JOIN N3 TURN RIGHT INTO WESTERN FREEWAY, TURN RIGHT INTO GREY STREET TURN LEFT INTO WEST STREET, TURN LEFT INTO ALIWAL STREET, TURN LEFT INTO PINE STREET, TURN RIGHT INTO RUSSEL STREET, TURN LEFT INTO LEOPOLD STREET, TO CITY MARKET, UNIVERSITY AVENUE TURN RIGHT INTO RANK NO. 231 WARWICK AVENUE AND RETURN WITH WARWICK AVENUE TURN LEFT INTO CANNONGATE ROAD ALONG N3 OFF RAMP AND USING THE SAME ROUTE IN THE OPPOSITE DIRECTION AND PROCEED TO KWA-DABEKA "A" TAXI RANK. 12.8 KWA-DABEKA D TO PINETOWN AND RETURN FROM KWA-DABEKA D TAXI RANK. PASSING KWA-DABEKA CLINIC TURN RIGHT INTO NORTH ROAD, TURN RIGHT INTO 3RD AVENUE JOIN DINKELMAN ROAD, TURN RIGHT INTO SHEPSTONE ROAD, TURN RIGHT CROMPTON STREET, TURN RIGHT INTO UNION LANE. TURN LEFT INTO GLENUGIE ROAD JOIN MOODIE STREET. TURN RIGHT INTO HILL STREET, INTO HILL TAXI RANK AND RETURN WITH HILL STREET, TURN LEFT INTO MOODIE STREET JOIN GLENUGIE ROAD, TURN RIGHT INTO LAUTH STREET, TURN LEFT INTO CROMPTON STREET, TURN LEFT INTO SHEPTONE ROAD, TURN RIGHT INTO DINKELMAN ROAD, TURN LEFT INTO 1ST AVENUE LEFT INTO NORTH ROAD AND PROCEED TO KWA-DABEKA "D" TAXI RANK. 12.9 KWA-DABEKA D TO DURBAN AND RETURNFROM KWA-DABEKA D TAXI RANK, PASSING KWA-DABEKA CLINIC TURN RIGHT INTO NORTH ROAD TURN RIGHT INTO 3RD AVENUE JOIN DINKELMAN ROAD, JOIN OTTO VOLEK ROAD JOIN STAPLETON ROAD, TURN LEFT TO M13 JOIN WESTERN FREE WAY, TURN RIGHT INTO GREY STREET TURN LEFT INTO WEST STREET TURN LEFT INTO ALIWAL STREET TURN LEFT INTO PINE STREET, TURN RIGHT INTO RUSSEL STREET TURN LEFT INTO LEOPOLD STREET TURN RIGHT INTO CITY MARKET UNIVERSITY AVENUE TURN RIGHT INTO RANK NO.231 WARWICK AVENUE AND RETURN WITH WARWICK AVENUE TURN LEFT INTO CANNONGATE ROAD ALONG N3 OFF RAMP AND USING THE SAME ROUTE IN THE OPPOSITE DIRECTION AND PROCEED TO KWA-DABEKA "D" TAXI RANK.

		transport Department: Transport Province of KwaZulu-Nata		GAZETTE LGKZNG74-2018-JAN REGION: ALL
12.10	FROM KK ROAD OT WESTERI INTO ALIV INTO LEC WARWICI CANNON	TO VOLEK ROAD JOIN STA N FREEWAY, TURN RIGHT I WAY STREET TURN LEFT IN POLD STREET, TO CITY MA K AVENUE AND RETURN AN	O NORTH ROAD TURN RIGHT INTO 12T PLETON ROAD TURN RIGHT INTO M13 J NTO GREY STREET TURN LEFT INTO W ITO PINE STREET, TURN RIGHT INTO RU ARKET, UNIVERSITY AVENUE TURN RIG ID RETURN WITH WARWICK AVENUE TU F RAMP AND USING THE SAME ROUTE F	IOIN N3 TURN RIGHT INTO EST STREET TURN LEFT JSSEL STREET, TURN LEFT HT INTO RANK NO.231/ JRNING LEFT INTO
12.11	ROAD TU WESTERI INTO ALIV INTO LEC WARWICI	RN LEFT INTO OTTO VOLEI N FREE WAY TURN RIGHT I WAL STREET TURN LEFT IN OPOLD, JOIN MARKET STRE K AVENUE AND RETURN WI	RN FROM CLERMONT TAXI RANK TURN I K ROAD JOIN STAPLETON ROAD, TURN NTO GREY STREET TURN LEFT INTO WI TO PINE STREET, TURN RIGHT INTO RU ET, UNIVERSITY AVENUE TURN RIGHT I TH WARWICK AVENUE TURN LEFT INTO E TO CLERMONT TAXI RANK.	RIGHT INTO M13 JOIN N3, EST STREET TURN LEFT JSSEL STREET, TURN LEFT INTO RANK NO. 231
12.12	1).PASSE STOPS,W 2) ON THI ENTERIN 3) ON THI 4) ENTRY PERMISS 5) WITHO ROUTE, A PASSENC 6) AT RAM IN THE DI 7)RANK P MUNICIP/ PROVINC 8) THE AL HAS BEEL SHOULD DUE TO I THE BOA RETURNE 9) THE VE	L CONDITIONS APPLICABLE NGERS MAY BE PICKED UF HICH SHALL EXCLUDE BUS E INBOUND TRIP TO DURBA G THE N3, UNTIL REACHING E TRIP TO MOLWENI WYEB OR RANKING ON PRIVATE ION OF THE LANDLORD, A UT HAVING ENTERED INTO AS CONTEMPLATED BY SEC GERS ON SUCH AGREEMEN NKS, WHETHER ON-STREET EMARCATED AREA MAY OC PERMITS OR LETTERS OF A AL AREAS, IN PARTICULAR IAL DESTINATIONS. LOCATION OF ANY ROUTE N APPROVED AND ALLOCA IT TRANSPIRE THAT THE R T HAVING BEEN APPROVED RD OR AS RESULT OF AN E ED TO THE BOARD FOR CO	AND/OR SET DOWN ONLY AT DESIGNA STOPS. AN, NO PASSENGERS MAY BE PICKED U OF UNIVERSITY AVENUE TAXI RANK NO.2 ANK, NO PASSENGERS MAY BE SET DO PROPERTY IS NOT PERMITTED WITHOUT COPY OF WHICH MUST BE SUPPLIED TO AN AGREEMENT WITH OTHER OPERAT CTION 88(2) OF ACT 2000, THE PICKING U IT MUST BE SUPPLIED TO THE BOARD. TOR OFF-STREET, ONLY THE TAXIS THAT COUPY THE RANK. EXCESS VEHICLES M UTHORITY MUST BE PRODUCED IN RES MAJOR TOWNS AND CITIES AND IN PAR OR PORTION OF ROUTE IS SUBJECT TO TED IN GOOD FAITH AND THAT SUCH RE OUTE OR PORTION THERE OF WILL, OR DASED ON INCORRECT OR FALSE INFO RROR.IN SUCH INSTANCE THE OPERAT	IPEN ROUTE FROM 231 WN UNTIL REACHING M13. UT THE WRITTEN D THE BOARD. TORS ON A COMMON UP OR SETTING OF AT CAN BE ACCOMADATED IUST HOLD ELSEWHERE. SPECT OF ALL RANKS IN RTICULAR INTER- O THE CONDITION THAT IT OUTE WILL BE INVALID R HAS CAUSED CONFLICT ORMATION SUPPLIED TO TING LICENCE MUST BE
12.13	KWADAB FROM KV TURN RIC ROAD, TU LEFT INT RIGHT IN UNIVERS WARWICI	EKA D TO DURBAN AND RE VADABEKA D TAXI RANK, P/ GHT INTO 3RD AVENUE, JOI JRN LEFT TO M13, JOIN N3, O WEST STREET, TURN LEI TO RUSSEL STREET, TURN ITY AVENUE, TURN RIGHT I K AVENUE, TURN LEFT INTO	TURN ASSING KWADABEKA CLINIC TURN RIGH N DINKLEMAN ROAD, JOIN OTTO VOLEH WESTERN FREE WAY, TURN RIGHT INT FT INTO ALIWAL STREET, TURN RI LEFT INTO LEOPOLD STREET, TURN RI NTO RANK NO. 231 WARWICK AVENUE D CANNONGATE ROAD ALONG N3 OFF F ECTION AND PROCEED TO KWADABEK/	K ROAD, JOIN STAPLETON TO GREY STREET, TURN TO PINE STREET, TURN IGHT INTO CITY MARKET, AND RETURN WITH RAMP AND USING THE
12.14	FROM KK DINKELM TURN RIC STREET, STREET, INTO RAN CANNON	AN ROAD JOIN OTTO VOLE GHT INTO WESTERN FREEV TURN LEFT INTO AILWAL S TURN LEFT INTO LEOPOLD JK NO. 231/ WARWICK AVEN	RN TO NORTH ROAD, TURN RIGHT INTO 12T K ROAD, JOIN STAPLETON ROAD, TURN VAY, TURN RIGHT INTO GREY STREET, TREET, TURN LEFT INTO PINE STREET, STREET, TO CITY MARKET, UNIVERSIT NUE AND RETURN WITH WARWICK AVEN F RAMP AND USING THE SAME ROUTE F	N RIGHT INTO M13 JOIN N3, TURN LEFT INTO WEST TURN RIGHT INTO RUSSEL Y AVENUE, TURN RIGHT NUE TURNING LEFT INTO



transportDepartment:

Transport

GAZETTE LGKZNG74-2018-JAN

REGION: ALL Province of KwaZulu-Natal 12.15 FROM KK RANK TURN LEFT INTO NORTH ROAD, TURN RIGHT INTO 12TH STREET, JOIN DINKELMAN ROAD, TURN RIGHT INTO SHEPSTONE ROAD, TURN RIGHT INTO CROMPTON STREET, TURN RIGHT INTO UNION LANE, TURN LEFT INTO GLENUGIE ROAD, JOIN MOODIE STREET, TURN LEFT INTO HILL STREET INTO HILL STREET TAXI RANK AND RETURN WITH HILL STREET, TURN LEFT INTO MOODIE STREET, JOIN GLENUGIE ROAD, TURN RIGHT INTO LAUTH STREET, TURN LEFT INTO CROMPTON STREET, TURN LEFT INTO SHEPSTONE ROAD, TURN RIGHT INTO DINKELMAN ROAD, TURN RIGHT INTO 1ST AVENUE, TURN LEFT INTO NORTH ROAD, TURN RIGHT INTO AND INTO KK TAXI RANK. 12.16 FROM RANK NO. 231 TAKING CANNONGATE ROAD OFF-RAMP, JOIN N3, TO JOIN M13 TO JOIN UNDERWOOD ROAD TURN INTO CAVERSHAME TURN LEFT INTO RAILWAY STREET TURN LEFT INTO HILL STREET AND INTO HILL STREET TAXI RANK AND RETURN ALONG THE SAME ROUTE IN REVERSE 12.17 FROM KWA-DABEKA A TAXI RANK. PASSING KK HOSTEL TURN LEFT INTO NORTH ROAD. TURN RIGHT INTO 3RD AVENUE JOIN DINKELMAN ROAD, JOINING OTTO VOLEK ROAD, JOIN STAPLETON ROAD, JOIN M13, JOIN N3 TURN RIGHT INTO WESTERN FREEWAY, TURN RIGHT INTO GREY STREET TURN LEFT INTO WEST STREET, TURN LEFT INTO ALIWAL STREET, TURN LEFT INTO PINE STREET, TURN RIGHT INTO RUSSEL STREET, TURN LEFT INTO LEOPOLD STREET, TO CITY MARKET, UNIVERSITY AVENUE TURN RIGHT INTO RANK NO. 231 WARWICK AVENUE AND RETURN WITH WARWICK AVENUE TURN LEFT INTO CANNONGATE ROAD ALONG N3 OFF RAMP AND USING THE SAME ROUTE IN THE OPPOSITE DIRECTION AND PROCEED TO KWA-DABEKA "A" TAXI RANK. 12.18 CLERMONT TO PINETOWN AND RETURN. 9.A. FROM CLERMONT TAXI RANK TURN RIGHT INTO CLERMONT ROAD JOIN POSSELT ROAD JOIN SHEPSTONE ROAD, TURN RIGHT INTO CROMPTON STREET, TURN RIGHT INTO UNION LANE, TURN LEFT INTO GLENUGIE ROAD JOIN MOODIE STREET, TURN RIGHT INTO HILL STREET INTO HILL STREET TAXI RANK. RETURN. FROM HILL STREET TURN LEFT INTO MOODIE STREET JOIN GLENUGIE ROAD, TURN RIGHT INTO LAUTH STREET, TURN LEFT INTO CROMPTON STREET, TURN LEFT INTO SHEPSTONE ROAD JOIN POSSELT ROAD JOIN CLERMONT ROAD TURN RIGHT INTO NORTH ROAD TO CLERMONT TAXI RANK. 12.19 FROM CLERMONT TAXI RANK TURN INTO CLERMONT ROAD JOIN POSSELT ROAD JOIN SHEPSTONE ROAD, TURN RIGHT INTO CROMPTON STREET, TURN RIGHT INTO LAUGHT STREET, TURN LEFT INTO GLENUGIE ROAD, TURN LEFT INTO OLD MAIN ROAD, JOIN RICHMOND ROAD, TURN RIGHT INTO TRAFFORD ROAD JOIN GOODWOOD ROAD, TURN LEFT INTO MAHOGANY ROAD A TO A DESIGNATED TAXI STOP AND RETURN ALONG THE SAME ROUTE TO CLERMONT TAXI RANK. FROM CLERMONT TAXI RANK TURN RIGHT INTO CLERMONT ROAD JOIN POSSELT ROAD JOIN SHEPSTONE ROAD, TURN RIGHT INTO CROMPTON STREET, TURN RIGHT INTO LAUTH STREET, TURN LEFT INTO GLENUGIE ROAD, TURN RIGHT INTO OLD MAIN ROAD JOIN RICHMOND ROAD, TURN RIGHT INTO TRAFFORD ROAD JOIN HILLCLIMB ROAD TO MONZA TO A DESIGNATED TAXI STOP AND RETURN TO CLERMONT TAXI RANK ALONG THE SAME ROUTE. FROM CLERMONT TAXI RANK TURN RIGHT INTO CLERMONT ROAD JOIN POSSELT ROAD SHEPSTONE ROAD, TURN RIGHT INTO CROMPTON STREET, TURN RIGHT INTO LAUTH STREET, TURN LEFT INTO GLENUGIE ROAD TURN RIGHT INTO OLD MAIN ROAD JOIN RICHMOND ROAD, TURN RIGHT INTO ALEXANDER ROAD, TURN LEFT TO MALCOLM ROAD, TURN RIGHT INTO CIRCUIT ROAD, TURN RIGHT INTO CLARK ROAD, TURN LEFT INTO ALEXANDER ROAD TO A DESIGNATED TAXI STOP AND RETURN ALONG THE SAME ROUTE TO CLERMONT TAXI RANK. 12.20 FROM KWADABEKA A TAXI RANK, PASSING KK HOSTEL TURN LEFT INTO NORTH ROAD, TURN LEFT INTO 3RD AVENUE JOINING DINKELMAN ROAD, TURN RIGHT INTO SHEPSTONE ROAD, TURN RIGHT INTO CROMPTON STREET, TURN RIGHT INTO UNION LANE, TURN LEFT INTO GLENUGIE ROAD JOINING MOODIE STREET, TURN LEFT INTO HILL STREET, INTO HILL STREET TAXI RANK AND RETURN WITH HILL STREET, TURN LEFT INTO MOODIE STREET JOIN GLENUGIE ROAD TURN RIGHT INTO LAUTH STREET, TURN LEFT INTO CROMPTON STREET, TURN LEFT INTO SHEPSTONE ROAD TURN RIGHT INTO

DINKELMAN ROAD TURN LEFT INTO NORTH ROAD, AND PROCEED TO KWA-DABEKA A TAXI RANK.

RANK.

		transport Department: Transport Province of KwaZulu-Nat	al	GAZETTE LGKZNG74-2018-JAN REGION: ALL
12.21	TURN RIG RIGHT IN JOIN MOO STREET, TURN LEF DINKELM	GHT INTO 3RD AVENUE JC TO CROMPTON STREET, DDIE STREET, TURN RIGH TURN LEFT INTO MOODIE TT INTO CROMPTON STRE	PASSING KWA- DABEKA CLINIC TURN RIG DIN DINKELMAN ROAD, TURN RIGHT INTO S TURN RIGHT INTO UNION LANE, TURN LEF IT INTO HILL STREET, INTO HILL TAXI RANK STREET JOIN GLENUGIE ROAD, TURN RIG EET, TURN LEFT INTO SHEPSTONE ROAD, O 1ST AVENUE, LEFT INTO NORTH ROAD A	CHEPSTONE ROAD, TURN TINTO GLENUGIE ROAD AND RETURN WITH HILL CHTINTO LAUTH STREET, TURN RIGHT INTO
12.22	DINKELM RIGHT IN RICHMON	AN ROAD, TURN RIGHT IN TO LAUTH STREET, TURN ID ROAD, TURN RIGHT IN	NTO NORTH ROAD, TURN RIGHT INTO 12TH ITO SHEPSTONE ROAD, TURN LEFT INTO C LEFT INTO GLENUGIE ROAD, TURN RIGHT TO TRAFFORD STREET, JOIN GOODWOOD 'ED TAXI STOP AND RETURN ALONG THE S	ROMPTON STREET, TURN INTO OLD MAIN ROAD, ROAD, TURN LEFT INTO

FROM KK TAXI RANK TURN LEFT INTO NORTH ROAD, TURN RIGHT INTO 12TH STREET JOIN DINKELMAN ROAD, TURN RIGHT INTO SHEPSTONE ROAD, TURN RIGHT INTO CROMPTON STREET, TURN RIGHT INTO LAUGHT STREET, TURN LEFT INTO GLENUGIE ROAD, TURN RIGHT INTO OLD MAIN ROAD, RICHMOND ROAD, TURN RIGHT INTO TRAFFORD STREET JOIN HILLCLIMB ROAD, TO MONZA ROAD TO A DESIGNATED TAXI STOP, AND RETURN ALONG THE SAME ROUTE TO KK TAXI RANK.

FROM KK TAXI RANK TURN LEFT INTO NORTH ROAD, TURN RIGHT INTO 3RD AVENUE JOIN DINKELMAN

ROAD, TURN RIGHT INTO SHEPSTONE ROAD, TURN RIGHT INTO CROMPTON STREET, TURN RIGHT INTO LAUGHT ROAD, TURN LEFT INTO GLENUGIE ROAD, TURN RIGHT INTO OLD MAIN ROAD, RICHMOND ROAD, TURN RIGHT INTO ALEXANDER ROAD, TURN LEFT INTO MALCOM ROAD, TURN RIGHT INTO CIRCUIT ROAD, TURN RIGHT INTO CLARK ROAD, TURN LEFT UNTO ALEXANDER ROAD TO A DESIGNATED TAXI STOP, AND RETURN ALONG THE SAME ROUTE TO KK TAXI RANK.

			transport Department: Transport Province of KwaZulu-Natal			GAZETTE LGKZNG74-2018-JAN REGION: ALL
1)	Ар	plication N	Number: APP0096170	2)	Gazette Number: LG	KZNG74-2018-JAN
3)	ID As	NO . 70073	EDENDALE ESIGODINI TAXI	4)	Applicant Address: 28 LOUISA CIRCLE GRANGE PIETERMARITZBURC KWA-ZULU NATAL 3201	3
5)			nce Holder: NOT APPLICABLE APPLICABLE	6)	Existing Licence Hol NOT APPLICABLE	der Address:
7)	Ту	pe of appli	cation: NEW OPERATING LICENCE	8)	Operating Licence N LGKZN0403000710	umber:
9)	Ve	hicle Type	: MINIBUS	10)	1 X 9 (SEATED) + 0 (S	STANDING)
11)	Re	gion: UMO	GUNGUNDLOVU			
12.1		EDENDAL RETEIF S FROM DE STREET L	IGODINI TERMINUS THROUGH GEOR .E ROAD RIGHT INTO LONGMARKET S TREET TERMINAL. STINATION ALONG PIETERMARITZ S .EFT INTO EDENDALE ROAD TO MUN NI TERMINUS.	STREET LE TREET LEF	FT INTO RETIEF STRE T INTO WEST STREET	ET TO DESTINATION AT
12.2				LEFT AT RETIEF STREET E OFF PIETERMARITZ T STREET. RIGHT INTO		
12.3		INTO EDE PIETERM FROM DE STREET L	ERMINUS AT ENHLAZATSHE THROUG NDALE ROAD RIGHT AT LONGMARKI ARITZ STREET TO DESTINATION POIL STINATION ALONG PIETERMARITZ S LEFT AT EDENDALE ROAD TO MUNIC TSHE TERMINUS.	ET STREET NT AT ASM, TREET LEF	LEFT AT RETIEF STR ALLS CAR PARK OFF I T INTO WEST STREET	EET LEFT AT PIETERMARITZ STREET. 7 RIGHT AT LOOP
12.4		1. SMERC	TO PIETERMARITZBURG.			
		MUNICIPA LEFT AT F FROM DE STREET L	IERO TERMINUS AT WATERWORKS T AL ROAD 7 TO EDENDALE ROAD RIGH PIETERMARITZ STREET TO DESTINA STINATION ALONG PIETERMARITZ S LEFT INTO EDENDALE ROAD TO MUN ERMINUS AT WATERWORKS.	IT AT LONG FION AT AS TREET LEF	GMARKET STREET LEI MAL'S CAR PARK OFF T INTO WEST STREET	FT AT RETIEF STREET F PIETERMARITZ STREET F RIGHT AT LOOP

			transport Department: Transport Province of KwaZulu-Natal			GAZETTE LGKZNG74-2018-JAN REGION: ALL
1)	Ар	plication N	lumber: APP0096173	2)	Gazette Number: LG	KZNG74-2018-JAN
3)	ID As	NO. 70092	GAMALAKHE TAXI OWNERS	4)	Applicant Address: P O BOX 12127 ANERLEY KWAZULU-NATAL	
					4240	
5)			nce Holder: NOT APPLICABLE APPLICABLE	6)	Existing Licence Hol NOT APPLICABLE	der Address:
7)	Ту	pe of appli	cation: NEW OPERATING LICENCE	8)	Operating Licence N	umber: NOTAVAILABLE
9)	Ve	hicle Type	: MINIBUS	10)	1 X 15 (SEATED) + 0	(STANDING)
11)	Re	gion: UGU	-OGWINI			
12.1		INTO P3-1	PROVED TAXI RANK IN ST FAITHS TURN IN , INTO APPROVED TAXI RANK IN PORT SH WARD ROUTE IN REVERSE.			
12.2		CHARTER	SERVICE			
						LU-NATAL ONLY.
			NG UP OR SETTING DOWN OF PASSENGE			
12.3		GAMALAK	THE TO PORT SHEPSTONE VIA SHELLY BE	ACH	ROUTE DESRIPTION:	
		ROAD, TU ONTO BAJ STREET A ONTO RE ALBERVIL RIGHT ON TURN RIG	MALAKHE TOWNSHIP, OUR TAXIS PROCE IRN LEFT ONTO MARINE DRIVE, PROCEED ZLEY STREET, TURN RIGHT ONTO REYNO IND BACK, TURN LEFT ONTO RYDER STRE YNOLD STREET, TURN LEFT ONTO MBANG LE ROAD, TURN LEFT ONTO UMZIMKHULU ITO N2 AND BACK TO R102, TURN LEFT ON GHT ONTO REYNOLD STREET OR STRAIGH LEFT ONTO R620 BACK TO GAMALAKHE U) TO R LD ST EET, T GO VA J SUG NTO M IT TO	620, TURN RIGHT ON REET, TURN LEFT ON URN LEFT ONTO BAZ LLEY AND BACK, TUF AR MILL ROAD /OLD I IAIN HARDING THROU AIKEN STREET, TURN	TO R012, TURN LEFT NTO DENNIS SHEPSTONE LEY STREET, TURN LEFT RN LEFT ONTO DURBAN ROAD,TURN JGH ESCOMBE STREET, N RIGHT ONTO R102/
		STOPPIN	G POINTS.			
		THEMBEL SURF BAY NASH SEF OFFICE,P SHOPRITI JUNIOR P PRIMERE PRIMARY SECONDA	MALAKHE TOWNSHIP, INKULU, EMQOLOM IHLE PICKING AND DROPPING OFF PASSE (, MYOLA, BEAXH TERMINUS, DAWN VIEW RVICE STATION, ESAVIDI TECHNICAL COLI ICKS PAY, PORT SHEPSTONE PROVINCIAI E CHECKERS, O.K. FURNITURE STORE, PC RIMARY, PORT SHEPSTONE SENIOR PRIM SKOOL, PORT SHEPSTONE SENIOR PRIM SKOOL, PORT SHEPSTONE PRIMARY, PO , R.A. ENGAR PRIMARY, MARBURG PRIMAI ARY, MARBURG SECONDARY, MERLEWOC DECISION: APPROVED.	ENGEF , OLD LEGE, L HOS DRT SI MARY, RT SH RY, M	RS IN THE FOLLOWIN MAC DONALD, SHELI ZEBRA-MBANGO VAI PITAL, PORT SHEPST HEPSTONE HIGH SCH SUID-NATAL HOERSH IEPSTONE SECONDA ERLEWOOD PRIMAR	G AREA:- ST MICHAELS, LY BEACH, DRIVE IN LLEY, OGWINI REGIONAL ONE POST OFFICE IOOL, PORT SHEPSTONE KOOL, SUID-NATAL RY SCHOOL, JAI HINDU (, MERLEWOOD

		transport Department: Transport Province of KwaZulu-Natal	GAZETTE LGKZNG74-2018-JAN REGION: ALL
12.4	GAMALA	KHE TO PORT SHEPSTONE ROUTE DESCRIPTION:	
	ONTO R1 STREET, N2/R102, TURN RIC ROAD, TL ONTO LO TURN RIC TURN LEI TO GAMA PASSENC ESIGEDLI VALLEY, CESIGEDLI VALLEY, TIMBERS TOWN, CI POLICE S PROVINC COAST A EXTENSIO		TREET, TURN RIGHT ONTO AIKEN ZLEY STREET, TURN RIGHT ONTO 'URN LEFT TO MARGATE TOWN, /E, PROCEED TO ROOSEVELDT O BOBBY LOCK ROAD, TURN ED TO BOBBY LOCK ROAD, AND TURN RIGHT TO LINKS ROAD, RN LEFT ONTO BUSHVALE ROAD : PICK UP AND DROP OF HIP, INKULU, QINABOUT, NE TOWN, ZEBRA / MBANGO SHEPSTONE / ESAVIDI ORT SHEPSTONE POST OFFICE, IEW, BEACH TERMINUS, MYOLA, EZINYONINI, MANABA FEDERATED IABA, ENKONGWENI, MARGATE ERS, CHECKERS, MARGATE PORTS SCHOOL, MARGATE Y, MARGATE AIRPORT, SOUTH AMALANDELA, MARGATE
12.5	PROCEEL UMZIMKH MBANGO REYNOLL DRIVE AN LEFT ONT ESCOMBI OWNERS QINABOU DROPPIN MARBURG SECONDA MARBURG SHEPSTC HOERSKO PAY, POF	MALAKHE TOWNSHIP PROCEED TO LAMALIA, TURN LEFT ON D TO MARBURG, TURN LEFT ONTO HARDING ROAD/ N2 AND HULU SUGAR MILL ROAD, TURN RIGHT ONTO ALBERSVILLE R VALLEY ROAD AND BACK, TURN RIGHT ONTO ALBERSVILLE D STREET, TURN RIGHT ONTO DENNIS PORT SHEPSTONE ST ND BACK, TURN RIGHT ONTO REYNOLD STREET, TURN LEFT TO R102, TURN LEFT ONTO R102, TURN LEFT ONTO AIKEN S E STREET AND BACK TO GAMALAKHE. STOPPING POINTS: G ASSOCIATION'S TAXIS TRANSPORT PASSENGERS FROM GA JT, ESIGEDLENI, EMQOLOMBENIAND THEMBALIHLE FULL OF IG OF PASSENGERS IN THE FOLLOWING AREA:- IZOTSHA, EM G BATES AND PORT SHEPSTONE TOWN, PICK AND DROP OF ARY, MELERWOOD SECONDARY, MERLEYWOOD PRIMARY, M G PRIMARY, R.A ENGAR PRIMARY, PORT SHEPSTONE PRIMA ONE SECONDARY, PORT SHEPSTONE JUNIOR AND SENIOR F OOL. PORT SHEPSTONE PROVINCIAL HOSPITAL, PORT SHEP STONE POST OFFICE, O.K. FURNITURE, SHOPRITE O KHE TOWNSHIP	BACK, TURN LEFT ONTO ROAD, TURN RIGHT ONTO E ROAD, PROCEED ONTO TREET, PROCEED TO MARINE ONTO BAZLEY STREET, TURN TREET AND TURN LEFT ONTO GAMALAKHE - MARGATE TAXI AMALAKHE TOWNSHIP, IMKULU, PASSENGERS PICKING AND MNQAMULEZWENI, SKOGHEIM, FF LEARNERS AT MARBURG MERLEWOOD PRE-PRIMARY. ARY, JAI HINDU PRIMARY, PORT PRIMARY, SUID-NATAL PSTONE HIGH SCHOOL, PICK 'N

	transport Department: Transport Province of KwaZulu-Natal	GAZETTE LGKZNG74-2018-JAN REGION: ALL
12.6	GAMALAKHE VIA MARGATE TO PORT SHEPSTONE ROUTE DESCRIPTION	N
12.7	MARGATE - GAMALAKHE TAXI OWNERS ASSOCIATION TAXIS FROM THE TOWN PICK UP PASSENGERS FROM MARGATE USING MARINE DRIVE, T ROAD, PROCEED TO WARSTKI DRIVE, ROOSEVELDT STREET, TURN RIG TURN RIGHT ONTO TEDDER STREET, PROCEED TO LOUIS BOTHA AVEN AND BACK TO PETER ROAD, PROCEED TO ROOSEVELDT STREET, WAR R620, PROCEED TO MARINE DRIVE, TURN RIGHT ONTO R102, TURN LEF TURN RIGHT ONTO CONNER STREET, TURN LEFT ONTO REYNOLD STRE SHEPSTONE STREET, AND BACK TO RYDER STREET, TURN RIGHT ONTO LEFT ONTO ROBINSON STREET, TURN LEFT ONTO REYNOLD STREET, T VALLEY ROAD AND BACK, TURN LEFT ONTO REYNOLD STREET, T URBAN ROAD, TURN RIGHT ONTO N2 AND BACK. TURN LEFT ONTO MA TO ESCOMBE STREET, RETURN TO MARGATE USING THE SAME ROUTE STOPPING POINTS: OUR TAXIS FROM OUR PICK UP POINTS IN MARGAT PASSENGERS FROM THE FOLLOWING AREAS: CHECKERS, PRIDE AND F MARGATE PRE - PRIMARY, VILLAGE OF HAPPINESS, MARGATE PRIVATE MARGATE PRE - PRIMARY, VILLAGE OF HAPPINESS, MARGATE PRIVATE MARGATE AIRPORT, EZIMSIMBINI, /LUSTRE PLATINU, KWAMALANDELA, ACADEMY, ENKONGWENI, MANABA, EZINYOWINI, KOMITI, ST MICHAEL'S BEACH, MYOLA, BEACH TERMINUS, DRIVE INN, DAWN VIEWOLD MAC DO STATION, PORT SHEPSTONE/ESYIDI TECHNICAL COLLEGE, DUWINI REG /ZEBRA/ UMBAUGO VALLEY, PICK N'PAY, PORT SHEPSTONE HIGH SCHO PROVINCIAL HOSPITAL, PORT SHEPSTONE JUNIOR PRIMARY, PORT SH SUID NATAL HOER SKOOL, PORT SHEPSTONE SENIOR PRIMARY, PORT SHEPSTONE SECONDARY, JAIHINDU, MARBURG PRIMARY, MERLERWO PRE/PRIMARY, MERLEWOOD SECONDARY, MARBURG SECONDARY, AN THE ABOVE MENTIONED ROUTE. DECISION: APPROVED.	URN RIGHT ONTO ERAMUS SHT ONTO ALEXANDER ROAD, IUE, LINKS ROAD, BOBBY LOCK STKI DRIVE, TURN LEFT ONTO T ONTO BAZLEY STREET, EET, TURN LEFT ONTO DENNIS O ESCOMBE STREET, TURN TURN LEFT ONTO MBANUO LEFT ONTO UMZIMKHULU/OLD AIN HARDING ROAD, PROCEED E AS MENTIONED ABOVE. E PICK UP AND DROP OFF PRIDE, MARGATE TOWN, ATE SPORTS SCHOOL, E HOSPITAL, EXTENSION 3&7, KWAGXAGXA, SOUTH COAST S, SURF BAY, ESKOM, SHELLY DNALD, NASH SERVICE GIONAL OFFICE, OSLO BEACH, OOL, PORT SHEPSTONE EPSTONE SENIOR PRIMARY, SHEPSTONE PRIMARY, PORT OD PRIMARY, MERLEWOOD
12.7	FROM GAMALAKHE TAXI RANK, TURN RIGHT INTO BUSHVALE ROAD, TU TURN RIGHT INTO TEDDER ROAD AND BACK, TURN LEFT ONTO LOUIS E INTO BOBBY LOCK, TURN, RIGHT ONTO LINKS ROAD, TURN RIGHT ONTO SEASLOPES, PROCEED TO WARTSKI DRIVE, THROUGH ERASMUS ROAD DRIVE, PROCEED TO R620 THROUGH TO MARINE DRIVE, TURN RIGHT O BAZLEY STREET, TURN LEFT ONTO REYNOLD STREET, TURN RIGHT ON STREET AND BACK, TURN LEFT ONTO RYDER STREET, TURN RIGHT ON LEFT ONTO REYNOLD, TURN LEFT ONTO MBANGO VALLEY ROAD AND E TURN LEFT ONTO UMZIMKHULU SUGAR MILL ROAD PROCEED TO MARE AND BACK, TURN LEFT ONTO MAIN HARDING ROAD OR PROCEED TO R SHEPSTONE.	30THA AVENUE, TURN RIGHT O ROOSEVELDT ROAD, PASS D, TURN RIGHT ONTO MARINE ONTO R102, TURN LEFT ONTO TO DENNIS SHEPSTONE ITO ESCOMBE STREET, TURN BACK TO ALBERSVILLE ROAD, BURG, TURN RIGHT ONTO R102
	STOPPING POINTS.	
	FROM GAMALAKHE TOWNSHIP, INKULU, QINABOUT, ESIGEDLENI, EMQO THEMBALIHLE AND KWAXABA TO MARGATE, PICKING UP AND DROPPIN FOLLOWING AREA: MARGATE EXTENSION 3&7, EZINSIMBI/ LUSTRE PLA' HOSPITAL MARGATE SPORT SCHOOL, MARGATE PRE-PRIMARY SCHOO SCHOOL, SOUTH COAST ACADEMY, MARGATE POLICE STATION, VILLAC PICK N PAY, SHOPRITE CHECKERS, KWAMALANDELA, KWAGXAGXA, EN EZINYONINI, IVUNGU, IKOMITI ST MICHAEL'S SURF BAY, SHELLY BEACH OLD MAC DONALD, DRIVE-IN, DAWN VIEW, NASH SERVICE STATION, PO TECHNICAL COLLEGE, OGWINI REGIONAL OFFICE, OSLO BEACH, ZEBRA PAY, PORT SHEPSTONE PROVINCIAL HOSPITAL, PORT SHEPSTONE POS CHECKERS IN PORT SHEPSTONE TOWN, PORT SHEPSTONE HIGH SCHO JUNIOR PRIMARY SCHOOL, PORT SHEPSTONE SENIOR PRIMARY, SUID- SHEPSTONE PRIMARY SCHOOL, PORT SHEPSTONE SECONDARY SCHO SCHOLL, MARBURG SECONDARY SCHOOL, MARBURG PRIMARY SCHOO SCHOOL, MERLEWOOD SECONDARY SCHOOL, MERLEWOOD PRIMARY PRIMERE SKOOL, AND BACK.	IG OFF PASSENGERS IN THE TING, MARGATE PRIVATE DL, MARGATE PRIMARY GE OF HAPPINESS, CHECKERS, KONGWENI, MANABA, , MYOLA BEACH TERMINUS, RT SHEPSTONE / ESAVIDI A/MBANGO VALLEY, PICK 'N ST OFFICE, SHOPRITE DOL, PORT SHEPSTONE NATAL HOERSKOOL, PORT DOL, JAIHINDU PRIMARY DL, R.A ENGAR PRIMARY



Transport

GAZETTE LGKZNG74-2018-JAN

Province of KwaZulu-Natal

REGION: ALL

12.8 GAMALAKHE VIA MARGATE VIA IVUNGU/ST MICHAEL/SHELLY BEACH/IZOTSHA ROUTE DESCRIPTION:

FROM GAMALAKHE TOWNSHIP OUR TAXIS PROCEED ONTO LAMALIA STRAIGHT TO ST MICHAEL'S, TURN LEFT ONTO MARINE DRIVE, PAST SURF BAY, ESKOM, SHELLY BEACH AND BACK STILL USING MARINE DRIVE, TURN LEFT INTO MARGATE TOWN, TURN RIGHT ONTO ERASMUS ROAD, PROCEED TO WARSTKI DRIVE ONTO ROOSEVELDT STREET PICKING UP AND DROPPING OF PASSENGERS, PROCEED ONTO TEDDER STREET, ACROSS BOBBY LOCK AND BACK, USING THE SAME ROUTE AS MENTIONED - ABOVE BACK TO GAMALAKHE TOWNSHIP.STOPPING POINTS: MARGATE - GAMALKHE ASSOCIATION'S TAXIS PICK UP AND DROP OFF PASSENGERS FROM GAMALAKHE TOWNSHIP, INKULU, THEMBALIHLE, EMQOLOMBENI, ENSAMUWINI, QIMAABOUT, ESIGEDLENI, KWAXABA, ST MICHAELS, SHELLY BEACH, IVUNGU EZINYONINI, MANABA, ENKONGWENI, MARGATEIN TOWN, VILLAGE OF HAPPINESS, MARGATE PRIVATE HOSPITAL, MARGATE SPORT SCHOOL, MARGATE PRE-PRIMARY, MARGATE PRIMARY, SOUTH COAST ACADEMY, AND EZINSIMBINI, LUSTRE PLATING OR VIA ZOTSHA USING BUSHYVALE ROAD ZOTSHA, TURN RIGHT ONTO R39, IE SHELLY BEACH, JOIN MARINE DRIVE TO MARGATE.

No.		transport Department: Transport Province of KwaZulu-Natal		GAZETTE LGKZNG74-2018-JAN REGION: ALL
1)	Applicatio	n Number: APP0096179	2)	Gazette Number: LGKZNG74-2018-JAN
3)		JN ZULU 5030714080 n: BUHLEBUYEZA TAXI ASSOCIATION	4)	Applicant Address: P O BOX 296 CATO RIDGE KWA-ZULU NATAL 3680
5)		cence Holder: MS GASA 9195543086	6)	Existing Licence Holder Address: PO BOX21051 CATO RIDGE 3680
7)	Type of ap	plication: NORMAL TRANSFER	8)	Operating Licence Number: LGKZN0403001988
9)	Vehicle Ty	pe: MINIBUS	10)	1 X 15 (SEATED) + 0 (STANDING)
11)	Region: UI	MGUNGUNDLOVU		
12.1	MASHA TO MAH ROAD, DROP, SIHONO DROP F	YIBOBU ROAD TO KWAJABULA LION PAR (HANDA ROAD,TURN RIGHT TO MAQATH/ TURN LEFT TO SIHONQANE DRIVE,TURN TURN LEFT TO SIHONQANE DRIVE, TURN QANE ROAD, TURN RIGHT INTO MANQINI R103, TURN RIGHT INTO CATO RIDGE TAX DUZI TO CAMPERDOWN	K ROAD I A ROAD(S LEFT TO I LEFT IN ROAD, TU KI DIRECT	TO VONONO ROAD, TUEN RIGHT INTO JRN RIGHT TO M52, TURN RIGHT PICK UP AND AND RETURN.
	TURN L BRIDGE KWAXII TURN F	.EFT TO MUTHI ROAD (MÝWENI) RETURN E (UMNGENI) UNTIL ETHEKU STORE, TURI MBA TAXI RANK. FROM KWAXIMBA TAXI R	TO M54 F N BACK T RANK JOII GHT R103	O D1004, TURN RIGHT INTO M54 UNTIL N M52 (MAGAYISA ROAD) PICK AND DROP, , TURN RIGHT INTO N3 TURN LEFT INTO R603,
12.3	SCHOC THE BF KWAXII	RIDGE (UMNGENI) UNTIL ETHEKÙ STORE, MBA TAXI RANK. KWAXIMBA TAXI RANK JOIN M52 (MAGAYI) RETURN TURN BA SA ROAE	M54 PASS EMKHAMBATHINI PRIMARY I TO M54 PICK AND DROP, TURN LEFT CROSS ICK TO D1004, TURN RIGHT INTO M54 UNTIL P) PICK AND DROP, TURN RIGHT TO EDDIE TO RIDGE TAXI RANK DIRECT AND RETURN.
12.4	FROM C RIGHT ALBER TO PIE TURN L OUTBC	TO UMLAAS ROAD INTO N3 TURN LEFT TO I LUTHULI TURN RIGHT INTO LANGA LIBA TERMARITZ, TURN RIGHT TO BOSHOFF S EFT HOOSEN HAFFEJEE TERMINAL NO.1 UND FAXI RANK INTO HAFFWJEE STREET, TUR	D ALEN P LELE STI TREET, T TAXI RAI	RN LEFT INTO R603 PICK UP AND DROP TURN ATON AVENUE DROP OFF ONLY ENTER CHIEF REET, TURN LEFT RETIEF STREET, TURN LEFT URN RIGHT HOSEEN HAFFEJJEE STREET NK. MASUKWANA ROAD, TURN LEFT TO OLD D TURN LEFT TO CATO RIDGE TAXI RANK.



Transport Province of KwaZulu-Natal GAZETTE LGKZNG74-2018-JAN REGION: ALL

12.5 UMSUNDUZI TO PIETERMARITZBURG

FROM UMSUNDUZI (KWAXIMBA) TAXI RANK RIGHT INTO M54 PASS EMKHATHINI PRIMARY SCHOOL, TURN LEFT TO MUTHI ROAD (MVWENI) RETURN TO M54 PICK AND DROP, TURN LEFT CROSS THE BRIDGE (UMNGENI) ETHEKU STORE, TURN BACK TO D1004, TURN RIGHT INTO M54 UNTIL KWAXIMBA TAXI RANK. FROM KWAXIMBA TAXI RANK JOIN M52 (MAGAYISA ROAD) PICK AND DROP, TURN RIGHT TO EDDIE HAGAN DRIVE, TURN RIGHT R103, TURN RIGHT INTO N3 TURN LEFT INTO R603 PICK UP AND DROP TURN RIGHT TO UMLAAD ROAD INTO N3 TURN LEFT ALEN PATON AVENUE DROP OFF ONLY ENTER CHIEF ALBERT LUTHULI TURN RIGHT INTO LANGA LIBALELE STREET, TURN LEFT RETIEF STREET, TURN LFT TO PIETERMARITZ, TURN RIGHT TO BOSHOFF STREET, TURN RIGHT HOSEEN HAFFEJEE TERMINAL NO.1 TAXI RANK DIRECT AND RETURN.

(II) FROM UMSUNDUZI (KWAXIMBA) TAXI RANK, TURN RIGHT TO M52 ENTER THE PICK POINT NO.3 (KWAMDLULI), TURN LEFT NAGLE DAM ROAD (M52) PASS NO.8,NO.7,NO.6,NO.5,NO.4,NO.3,NO.2,NO.1 PICK UP AND DROP, TURNRIGHT TO MBAVA & NAGLE DAM PICK UP DROP AND TURN BACK INTO M52 TO ENTER THE PICK POINT NO.3 (KWAMDLULI), TURN RIGHT CROSS THE BRIDGE STRICTLY NO PICK UP UNTIL R103 PICK UP AND DROP, TURN RIGHT INTO N3 TURN LEFT TO ALEN PATON AVENUE DROP OFF ONLY ENTER CHIEF ALBERT LUTHULI TURN RIGHT INTO LANGA LIBALELEL STREET, TURN LEFT RETIEF STREET, TURN LEFT TO PIETERMARITZ, TURN RIGHT TO BOSHOFF STREET, TURN RIHGT HOSEEN HAFFEJEE STREET, TURN LEFT AND RETURN.

(III) FROM UMSUNDUZI (KWAXIMBA) TAXI RANK, TURN RIGHT TO M54 ENTER ISITHUMBA PICK POINT NO.1 PASS ISITHUMBA TOUISM, PASS INTONGELA SCHOOL (ISIKHELEKEHLE) JOIN R103 PASS INCHANGA NO PICK UP, ENTER RADHOR, R103 PICK UP AND DROP TURN RIGHT INTO N3 TURN LEFT INTO R603 PICK UP AND DROP TURN RIGHT TO UMLAAS ROAD INTO N3 TURN LEFT TO ALEN PATON AVENUE DROP OFF ONLY ENTER CHIEF ALBERT LUTHULI TURN RIGHT INTO LANGA LIBALELE STREET, TURN LEFT RETIEF STREET, TURN LEFT TO PIETERMARITZ, TURN RIGHT TO BOSHOFF STREET, TURN RIGHT HOSSEEN HAFFEJJEE STREET, TURN LEFT HOOSEN HAFFEJEE TERMINAL NO.1 TAXI RANK DIRECT AND RETURN.

	transport Department: Transport Province of KwaZulu-Natal		GAZETTE LGKZNG74-2018-JAN REGION: ALL
1)	Application Number: APP0096180	2)	Gazette Number: LGKZNG74-2018-JAN
3)	Applicant: SC SOOKDAHOO ID NO. 6610135203081 Association: NORTHERN SUBURBS TAXI ASSOCIATION	4)	Applicant Address: 131 SIRKHOD ROAD ORIENT HEIGHTS PIETERMARITZBURG 3201
5)	Existing Licence Holder: NOT APPLICABLE ID NO. NOT APPLICABLE	6)	Existing Licence Holder Address: NOT APPLICABLE
7)	Type of application: NEW OPERATING LICENCE	8)	Operating Licence Number: LGKZN0403001206
9)	Vehicle Type: MINIBUS	10)	1 X 12 (SEATED) + 0 (STANDING)
11)	Region: UMGUNGUNDLOVU		

		transport Department: Transport Province of KwaZulu-Nat	_ tal	GAZETTE LGKZNG74-2018-JAN REGION: ALL
12.1	4. NORTH	HDALE N0.4 – OLYMPIA W	/AY.	
		FROM: REGINA/RESERV TERMINAL NO2—OFF CH	OIR- NORTHDALE PRIMARY SCHOO IURCH (KPC0001).	L (KPR0017) TO FREEDOM
		GINA, OLYMPIA, DECCAN THA (GREYTOWN), CHUR	I, BALHAMBRA, NAIDOO, CHOTA MO RCH.	TALA (OLD GREYTOWN),
			JARE TERMINAL NO2 –OFF CHURCH E PRIMARY SCHOOL (KPR00017)	ł (KPC0001) TO
		OTALA (OLD GREYTOWN	ELE (LONGMARKET), MURPHY, CHUI I), NAIDOO, BALHAMBRA, DECCAN, C	
	ALTERNA	TIVE ROUTING		
	OUTBOUI A CHURC	ND H, NEW GREYTOWN, OLD	D GREYTOWN.	
	ROAD TO ALONG T SECOND/ ALLANDA BAIJOO : BOSHOP:	F-LOADING OF PASSENG OLD GREYTOWN ROAD,	ERS PERMITTED ALONG GREYTOW AND IN OHRTMAN ROAD FROM MAN UTE, THE LOADING OF PASSENGER OWN	NNING AVENUE TO ECHO ROAD.
	DECCAN DRESDA EAST: CH EAST : LC FAILSWO	: JUDITH – OLYMPIA : MARION OLYMPIA URCH _LOOP NGMARKET _ CHURCH RTH		
	OLD GRE MANNING LONGMAI	DNGMARKET _ CHURCH YTOWN: MANCHESTER – S: EAST - ORTHMANN RKET : MURPHY – EAST A EAST ORTHMANN	NEW GREYTOWN	
	MINERVA	: MINERVA – MINERVA : OLD GREYTOWN TULSH	-11	
	NERINA OLD GRE	KHAN – OLD GREYTOWN YTOWN : KHAN – BALHAN YTOWN: MANCHESTER –	MBRA	
	REGINA : TULSHI.	RESEVIOR – KNOLL		

	transport Department: Transport Province of KwaZulu-Natal		GAZETTE LGKZNG74-2018-JAN REGION: ALL
1)	Application Number: APP0096182	2)	Gazette Number: LGKZNG74-2018-JAN
3)	Applicant: DANKIZA TOURS DANKIZA TOURS ID NO. 201215820907 Association: NOT AVAILABLE	4)	Applicant Address: P O BOX 101049 SCOTTSVILLE 3209
5)	Existing Licence Holder: NOT APPLICABLE ID NO. NOT APPLICABLE	6)	Existing Licence Holder Address: NOT APPLICABLE
7)	Type of application: INCREASE IN CARRYING CAPACITY AND COV AND CONVERSION	8)	Operating Licence Number: 1326249
9)	Vehicle Type: OTHER	10)	1 X 21 (SEATED) + 0 (STANDING)
11)	Region: UMGUNGUNDLOVU		
12.1	1 CHARTER SERVICE AND THEIR-PERSONAL-EFF	ECTS:	
	FROM PIETERMARITZBURG AIRPORT TO PRE-A TOURIST ATTRACTIONS WITHIN THE PROVINCE		

		transport Department: Transport Province of KwaZulu-Natal		GAZETTE LGKZNG74-2018-JAN REGION: ALL
1)	Application I	Number: APP0096185	2)	Gazette Number: LGKZNG74-2018-JAN
3)	Applicant: V ID NO. 76022 Association:		4)	Applicant Address: NGANGEZWE AREA EMKHAMBATHINI KWA-ZULU NATAL 3650
5)	Existing Lice ID NO. NOT /	ence Holder: NOT APPLICABLE APPLICABLE	6)	Existing Licence Holder Address: NOT APPLICABLE
7)	Type of appl	ication: NEW OPERATING LICENCE	8)	Operating Licence Number: NOTAVAILABLE
9)	Vehicle Type	: OTHER	10)	1 X 0 (SEATED)
11)	Region: DUF	BAN WEST		
12.1	2.1 I LIVE AT HOUSE NUMBER 162230 UNDER NGANGEZWA AREA, LEADERSHIP OF MANYAVU TRADITIONAL AUTHORITY. I FIRST PICK UP STUDENTS AT NGANGEZWA FROM THE GATE OF STUDENT HOME, CARRY ON CROSSING MSHWATI BRIDGE CARRY ON AND TAKE LEFT TO MHALE ROAD. I TURN THERE AND GO TO NTETHELELO ROAD TO NO9 KWAXIMBA. I TURN LEFT TO NADGE DAM ROAD TOWARDS NO7 OPHOKWENI WHERE IS MY LAST PICK-UP BEFORE, BACK TO MAIN ROAD I CARRY ON USING MAIN ROAD MR566R TOWARDS ADDIE HAGAN DRIVE THEN TURN LEFT TO MADELENI PICK UP THERE AND TURN BACK TO ADDIE HAGAN DRIVE THROUGH TO R103 THEN TAKE RIGHT, PROCEED TO CATO RIDGE THEN TAKE LEFT BELOW THE BRIDGE AGAIN TURN LEFT TO GEORGE CATO PRIMARY SCHOOL. GEORGIES PRE-SCHOOL AND PEDDING PRE-SCHOOL, DROP OFF STUDENTS AND CARRY ON TO CAMPERDOWN R103 OR USING N3 WHERE IS MY LAST DROP-OFF AT CAMPERDOWN PRIMARY SCHOOL.			

			transport Department: Transport Province of KwaZulu-Natal		GAZETTE LGKZNG74-2018-JAN REGION: ALL
1)	Ар	plication N	lumber: APP0096186	2)	Gazette Number: LGKZNG74-2018-JAN
3)	ID İ	plicant: NE NO. 74010 sociation:		4)	Applicant Address: BOX 47 CATO RIGDE KWAZULU NATAL 3680
5)			nce Holder: NOT APPLICABLE APPLICABLE	6)	Existing Licence Holder Address: NOT APPLICABLE
7)	Тур	be of appli	cation: NEW OPERATING LICENCE	8)	Operating Licence Number: NOTAVAILABLE
9)	Veł	nicle Type	: OTHER	10)	1 X 0 (SEATED)
11)	Re	gion: UMG	UNGUNDLOVU		
12.1		SCHOLAR	S AND THEIR PERSONAL EFFECTS:		
		AUTHORI CARRY O AND GO T NO7 OPH ROAD MR TURN BAG RIDGE TH GEORGIE	TY. I FIRST PICK -UP STUDENTS AT NGAN N CROSSING MSHWATI BRIDGE CARRY O O NTETHELELO ROAD TO NOG KWAXIMB. OKWENI WHERE MY LAST PICK-UP BEFOR 566R TOWARDS ADDIE HAGAN DRIVE THE CK TO ADDIE HAGAN DRIVE THROUGH TO IAN TAKE LEFT BELOW THE BRIDGE AGAII S PRE - SCHOOL AND PEDDINGTON PRE -	IGEZW N ANE A. I TU RE BAG EN TU R103 N TUR SCHG	D TAKE LEFT TO MHALE ROAD. TURN THERE JRN LEFT TO NADGLE DAM ROAD TOWARDS CK TO MAIN ROAD. I CARRY ON USING MAIN RN LEFT TO MADELENI PICK UP THERE AND

	transport Department: Transport Province of KwaZulu-Natal		GAZETTE LGKZNG74-2018-JAN REGION: ALL
1)	Application Number: APP0096188	2)	Gazette Number: LGKZNG74-2018-JAN
3)	Applicant: ZD KESWA ID NO. 6009255182086 Association: UMZIMKHULU TAXI OWNERS ASSOCIATION	4)	Applicant Address: P.O BOX 807 UMZIMKHULU KWAZULU NATAL
5)	Existing Licence Holder: NOT APPLICABLE ID NO. NOT APPLICABLE		4000 Existing Licence Holder Address: NOT APPLICABLE
7)	Type of application: NEW OPERATING LICENCE	8)	Operating Licence Number: NOTAVAILABLE
9)	Vehicle Type: MINIBUS TAXI	10)	1 X 9-16 (SEATED) + 0 (STANDING)
11)	Region: SISONKE		
12.1	UMZIMKHULU RIVERSIDE TO KOKSTAD.		
	FROM UMZIMKHULU(RIVERSIDE) TAXI RANK PROCEED AND PASS NYANISWENI LOCATION CROSS RAILWAY LINE PROCEED SIDIKEDENI LOCATION PROCEED AND PASS EGITON LOCATION PROCEED AND PASS MALENGE BRIDGE PROCEED AND NTSIKENI POLICE STATION PROCEED AND PASS BAWINILE STORE AND PASS BHISHOBI PROCEED AND PASS ZAMA STORE AND CROSS MARHEWENI BRIDGE PROCEED AND PASS NOMARHANKANA LOCATION PROCEED AND PASS MKANGALA LOCATION ,DONTSU MLEZANA PROCEED AND PASS DRSSIN LOCATION AND PASS MABHOKISI FARM PROCEED AND PASS MARHELANE GARAGE PROCEED AND PASS DIKOKO FARM PROCEED AND PASS ETRICK PROCEED AND PASS KWAKHATHI FARM PROCEED AND PASS KARK POST PROCEED AND PASS TSHAYAMOYA ROAD PROCEED AND PASS MT CARRY SCHOOL AND PASS SHELL GARAGE PROCEED AND PASS POLICE STATION TURN LEFT TO KOKSTAD TAXI RANK AND RETURN ON THE SAME ROUTE.THERE ARE PICK-UPS AND DROP-OFF ALONG THE WAY.		
12.2			
12.3		FROM UN ND PASS HOOL PF ID PICK-U I N2 DRO IASGRAV	AZIMKULU TAXI RANK TURN RIGHT JOIN R56 S IBISI TOWNSHIP PROCEED AND PASS ROCEED AND TURN RIGHT TO RIETVLEI TAXI JPS RETURN BACK AND TURN RIGHT JOIN R56 P -OFF AND PICK-UPS PROCEED AND TURN YE STREET PROCEED AND TURN LEFT JOIN
12.4	FROM UMZIMKULU TAXI RANK TURN RIGHT JOIN AND PASS IBISI/ SHIP PROCEED AND PASS RIET JUCTION PROCEED AND TURN RIGHT JOIN R56, TURN RIGHT JOIN DOWER STREET TO KOKSTAL	VLEI LOO PASS W	CATION PROCEED AND PASS NGQUMARHENI IMPY PROCEED AND JOIN HOPE STREET
12.5	FROM UMZIMKULU TAXI RANK TURN RIGHT JOI PROCEED AND PASS IBISI/SHIP PROCEED PASS NGQUMARHENI JUNCTION PROCEED AND TURN HOPE STREET PROCEED TURN RIGHT JOIN DOV ON THE SAME ROUTE.	RIETVLE	EI LOCATION PROCEED AND PASS, IOIN R56, PASS WIMPY PROCEED AND JOIN

	transport Department: Transport Province of KwaZulu-Natal	GAZETTE LGKZNG74-2018-JAN REGION: ALL
12.6	DEPARTURE FROM: UMZIMKULU TO DESTINATION: RIGHT JOIN R56 PASS CLYDESDALE PROCEED AND PROCEED AND TURN RIGHT JOIN R56 PASS WIMPY, TURN LEFT JOIN R56 PASS CEDAVILLE PROCEED AN MATATIELE TAXI RANK AND RETURN ON THE SAME	PASS IBISI TOWNSHIP, RIETVLEI LOCATION PROCEED JOIN HOPE STREET PROCEED AND ND TURN RIGHT JOIN MARKET STREET TO
12.7	FROM UMZIMKHULU TAXI RANK TURN LEFT JOIN R5 PROCEED AND PASS THORNVILLE PROCEED AND JO ALBERT STREET PROCEED TURN RIGHT JOIN LANG. BOSCHOF TURN LEFT TO SHOPRITE PIETERMARITZ ROUTE.	DIN ALEXANDER PROCEED TURN LEFT JOIN CHIEF ALIBALELE STREET PROCEED TURN LEFT JOIN
12.8	UMZIMKHULU TO DURBAN UMZIMKHULU TAXI RANK TURN LEFT JOIN R56 PROC AND TURN RIGHT JOIN UMLAAS ROAD AND JOIN N3 PLAZA PROCEED AND TURN LEFT TO M1 RICHMONE ROAD PROCEED JOIN M31 OLD MAIN ROAD (DROP O CROMPTON ROAD TURN LEFT TO M13 PROCEED AN STREET AND TURN LEFT TO BROOK ROAD AND TUR	PASS CAMPERDOWN PASS MARIAN HILL TOLL OROAD OFF RAMP TURN LEFT TO RICHMOND OFF) AND PROCEED AND TURN RIGHT TO ID TURN RIGHT TO BEREA ROAD JOIN WEST
	PINETOWN ALTERNATIVE ROUTE:FROM UMZIMKULU IXOPO,PASS RICHMOND TURN RIGHT TO UMLAAS R M13 TURN LEFT TO M31 OLD MAIN ROAD (DROP OFF TURN LEFT TO M13 JOIN N3 PROCEED TURN RIGHT LEFT TO BROOK ROAD AND TURN RIGHT TO DURBA	OAD JOIN N3 TAKE M13 OFF RAMP PROCEED ON PROCEED AND TURN RIGHT TO CROMPTON TO BEREA ROAD JOIN WEST STREET AND TURN
	RETURN ROUTE:FROM THEATRE LANE TAXI RANK J STREET TURN LEFT TO PINE STREET JOIN N3 PASS UMLAAS ROAD TURN LEFT TO R56 PASS RICHMOND UMZIMKHULU TAXI RANK.	MARIAN HILL, PASS CAMPER DOWN TURN LEFT TO
12.9	FROM UMZIMKULU TAXI RANK TURN RIGHT JOIN R5 PASS IBISI LOCATION PROCEED AND PASS RIETVLE LEFT JOIN N2 PASS MT. AYLIFF PASS MT. FRERE. TH DROP OFFS PROCEED AND PASS TSOLO BRANCH P BRIDGE PROCEED AND TURN RIGHT. JOIN EAGLE S ON THE SAME ROUTE.	I LOCATION AND HOSPITAL PROCEED AND TURN IERE ARE DROP OFFS, PASS QUMBU. THERE ARE ROCEED PASS NORTH CREST CROSS UMTATA
12.10	FROM UMZIMKHULU TAXI RANK TURN RIGHT JOIN R MABHOLIDI BRANCH AND THERE ARE DROP-OFFS & & PICK-UPS) PROCEED TO ELUTHUMENI THERE ARE AND SLOVAS (DROP-OFFS & PICK-UPS) PROCESS TO PICK-UPS) PROCEED AND CROSS MATUGULU BRIDO PROCEED AND CROSS IBISI LOCATION TO ESIMPINT PROCEED & CROSS ELUCINGWENI BRIDGE TO KOK KWANKOSI STOP (DROP-OFF & PICKUPS) PROCEED PROCESS & PASS GRAVE YARD TO PHOLAPAKI & M PROCESS AND PASS KWANOBILA SCHOOL & RIETVL BRIDGE & PASS BRIDGE PASS ERHAWUKA BRANCH SAME ROUTE.	PICK-UPS PASS STRAL HOEK BRANCH (DROP-OFF (DROP-OFFS & PICK UPS) PROCESS TO KWAZULU D DUZE & S.DAMOYI THERE ARE (DROP-OFFS & GE, TO MLOZANA (DROP-OFFS &PICK-UPS) SHWENI & ESIHLAHLENI (DROP-OFFS & PICK-UPS) SHILL STOP (DROP-OFF & PICKUPS) PROCEED TO TO KWANKOSI STOP (DROP-OFFS & PICK-UPS) AHOBE BRANCH (DROP-OFFS & PICK-UPS) LEI J.S.S. PROCEED AND CROSS DONKERHOEK
12.11	FROM UMZIMKHULU TAXI RANK TURN LEFT JOIN R5 PROCEED AND PASS AND HOPEWELL BRANCH AND HIGH SCHOOL PROCEED AND PASS KFC AND TURN ROUTE. N.B:THERE ARE PICK-UPS AND DROP-OFFS ALONG	TURN LEFT JOIN MARGARET STREET PASS IXOPO RIGHT TO IXOPO TAXI RANK AND RETURN ONTHE



GAZETTE LGKZNG74-2018-JAN

Transport
Province of KwaZulu-Natal

REGION: ALL

12.12 FROM UMZIMKHULU RIVERSIDE TAXI RANK PASS CREIGHTON JOIN R612 TURN LEFT PROCEED DONNYBROOK TURN RIGHT JOIN R617 PASS BULWER PROCEED TURN LEFT JOIN N3 PASS MOOI RIVER PASS TUGELA TOLL PLAZA PROCEED PASS VAN RENEEN, MONTROSE HARRISMITH, WARDEN, VILLIERS PLAZA PROCEED AND PASS GROOTVLEI PROCEED AND PASS DE HOEK TOLL PLAZA HEIDELBERG TURN LEFT TO VOLSOORUS TAXI RANK. THERE ARE DROP-OFFS PROCEED AND JOIN N3 PROCEED AND TURN LEFT JOIN M2 TURN LEFT TO CITY DEEP. THERE ARE DROP-OFFS PROCEED JOIN HARROW ROAD THROUGH COMMISSIONER STREET PROCEED AND TURN RIGHT JOIN RISSIK STREET PROCEED TURN RIGHT JOIN DE VILLIERS STREET, TRUMP STREET TURN RIGHT TO (WEST GATE) SELBY, MARTIN STREET. THERE ARE DROP-OFFS PROCEED AND TURN LEFT JOIN MTEMI PILISO STREET PROCEED AND JOIN BREE STREET. THERE ARE DROP-OFFS PROCEED TURN LEFT JOIN RISSIK STREET PROCEED TURN RIGHT JOIN DE VILLIERS STREET TURN LEFT JOIN WANDERERS STREET PROCEED AND TURN LEFT TO JOHANNESBURG PARK CITY RANK. 12.13 DEPART FROM RIVERSIDE TO DESTINATION HARDING FROM UMZIMKULU (RIVERSIDE) TAXI RANK PROCEED AND PASS NYANISWENI LOCATION CROSS RAILWAY LINE PROCEED AND PASS SIDIKIDENI LOCATION, PROCEED AND PASS EGITON LOCATION, PROCEED AND PASS NTSIKENI PROCEED MALENGE BRIDGE PROCEED AND PASS BAWINILE STORE PROCEED AND PASS BHISHOBHI TRIBAL AUTHORITY PROCEED AND PASS ZAMA STORE AND CROSS MARHEWINI BRIDGE PROCEED AND PASS NOMARHANJANA LOCATION PROCEED AND PASS MAKANGALA LOCATION, DONTSU MLENZANA PROCEED TURN LEFT TO SINGISI FOREST PRODUCT PASS MPHURHU PLANTATION, NGUNJINI. NJUNGA, SEKELAN NCAMBELE KWAMADLATHU FARM, REDSDALE LOCATION, KWAFILE LOCATION LANGEWAGHT PLANTATION PROCEED TO NGQUMARHENI JUCTION TURN LEFT JOIN R56 PROCEED AND PASS MDLANTSIMBI FOREST AND THEN PASS ENGELE FOREST AND PASS MAGALELA SERVICE STATION TURN RIGHT JOIN N2 PROCEED AND PASS FOREST PLANTATION AND PASS GUY SAWMILL PROCEED AND PASS WEZA JUNCTION PROCEED AND TURN RIGHT JOIN MURCHISON PROCEED AND CROSS STOP STREET, CROSS MUSGRAVE STREET PROCEED AND TURN LEFT JOIN FIELD STREET TO HARDING TAXI RANK AND RETURN ON THE SAME ROUTE. NB:THERE ARE PICK UPS AND DROP OFFS ALONG THE WAY. FROM: UMZIMKULU RIVERSIDE TO DESTINATION: PIETERMARITZBURG FROM UMZIMKULU RIVERSIDE 12.14 TAXI RANK JOIN T8 ROAD PROCEED AND PASS CREIGHTON PROCEED AND JOIN R612 PROCEED AND JOIN R56 PROCEED AND PASS RICHMOND PROCEED AND JOIN ALEXANDER ROAD PROCEED AND TURN LEFT JOIN CHIEF ALBERT LUTHULI STREET TURN RIGHT JOIN LANGALIBALELE STREET TURN LEFT JOIN BOSCHOFF STREET TURN LEFT TO PIETERMARIZBURG TAXI RANK AND RETURN ON THE SAME ROUTE 12.15 FROM UMZIMKULU RIVERSIDE TO DESTINATION: DURBAN FROM UMZIMKULU RIVERSIDE TAXI RANK JOIN T8 PROCEED PASS CREIGHTON AND JOIN R612 TURN RIGHT PROCEED PASS R612 TURN RIGHT PROCEED PASS IXOPO TURN LEFT JOIN R56 PROCEED PASS RICHMOND PROCEED AND TURN TO UMLAZI ROAD PROCEED AND JOIN N3 AND PASS COMPERDOWN PROCEED AND TURN LEFT TO RICHMOND ROAD DROP-OFF AND PROCEED TURN RIGHT TO CROMPTON ROAD, TURN LEFT TO M13 PROCEED TO JOIN N3 PROCEED TURN RIGHT TO BEREA ROAD AND TURN LEFT JOIN WEST STREET TURN LEFT TO DURBAN THEATRE LANE AND RETURN ON THE SAME ROUTE. NB.THERE ARE DROP - OFFS ALONG THE WAY. 12.16 UMZIMKULU(RIVERSIDE) TO DESTINATION: UMZIMKULU TAXI RANK FROM UMZIMKULU RIVERSIDE TAXI RANK JOIN T8 ROAD PROCEED AND PASS MALENE SAW MILL PROCEED AND CROSS NGWANGWANE BRIDGE PROCEED AND PASS SANYONGWANA HIGH SCHOOL PROCEED AND CROSS UMZIMKULU BRIDGE PROCEED PASS MONDI, CREIGHTON PROCEED TURN RIGHT JOIN T52 PROCEED AND PASS MAHEHLE LOCATION PROCEED AND PASS NCOMANI HIGH SCHOOL PROCEED AND TURN RIGHT TO JOIN R56 AND TURN RIGHT TO UMZIMKULU TAXI RANK AND RETURN ON THE SAME ROUTE. 12.17 UMZIMKULU (RIVERSIDE) TO DESTINATION: IXOPO FROM UMZIMKULU RIVERS TAXI RANK JOIN T8 ROAD PROCEED AND PASS MALENGE SAW MILL PROCEED AND CROSS NGWANGWANE BRIDGE PROCEED AND PASS SONYONGWANA HIGH SCHOOL PROCEED AND CROSS UMZIMKULU BRIDGE PROCEED AND PASS MONDI PROCEED AND PASS CREIGHTON PROCEED AND PASS MEALIES FACTORY JOIN R612 PROCEED AND PASS TREATED TIMBER PROCEED AND PASS ESKOM PROCEED CLOVER SA PROCEED AND TURN RIGHT JOIN MARGARET ROAD AND TURN LEFT TO IXOPO TAXI RANK AND RETURN ON THE SAME ROUTE.NB:THERE ARE PICK-UPS AND DROP-OFFS ALONG THE WAY.

		transport Department: Transport Province of KwaZulu-Natal		GAZETTE LGKZNG74-2018-JAN REGION: ALL
1)	Application	Number: APP0096202	2)	Gazette Number: LGKZNG74-2018-JAN
3)	ID NO. 6012	NM NGQULUNGA 170805088 I: POMEROY TAXI ASSOCIATION	4)	Applicant Address: P.O BOX 2011 POMEROY 3020
5)	Existing Lic ID NO. 9212	ence Holder: P NGQULUNGA 175674086	6)	Existing Licence Holder Address: PRIVATE BAG X522 TUGELA FERRY 2010
7)	Type of app	lication: NORMAL TRANSFER	8)	Operating Licence Number: LGKZN0203000530
9)	Vehicle Typ	e: MINIBUS	10)	1 X 15 (SEATED) + 0 (STANDING)
11)	Region: UM	ZINYATHI		
12.1	POMERO	DY TO TUGELA FERRY.		
		OMEROY TAXI (SHEPSTONE STREET) TURN NK OFF- LOAD & LOAD AND RETURN	I LEF1	T ONTO R33 FOLLOW R33 TO TUGELA FERRY
	FOLLOW LEFT INT STREET FOLLOW DANNHA NEWCAS FOLLOW FOLLOW M2 OFF- FROM E STREET COMMIS RIGHT IN WANDEF RETURN ALTERN FOLLOW TURN LE STREET FOLLOW DANNHA NEWCAS TURN LE (R543), F STREET TURN LE GREYLIN	/ R33 TO HELPMEKAAR, FOLLOW R33 TO W TO VICTORIA STREET (R68), FROM VICTORI (R68), FROM KARL LANDMAN STREET FOL / R621 TO HATTINGSPRUIT, FROM HATTING STLE TURN LEFT ONTO R34 (MEMEL), FOLL / R34 TO COMELIA (R103), FOLLOW R103 TO / N3 TO HEIDELBURG, FOLLOW N3 TO JOHA RAMP ONTO SIEMERT ROAD (M31), FROM ND STREET OFF RAMP ONTO ANDERSON S , FROM NUGGET STREET TURN LEFT INTO SIONER STREET TURN RIGHT INTO RISSIK NTO DEVILLERS STREET, FROM DEVILLERS RERS TURN LEFT INTO NOORD STREET JO I. POMEROY TO JOHANNESBURG. IATIVE 2 FROM POMEROY TAXI RANK (SHEI / R33 TO HELPMEKAAR, FOLLOW R33 TO W EFT INTO VICTORIA STREET (R68), FROM VI (R68), FROM KARL LANDMAN STREET FOLI / R621 TO HATTINGSPRUIT, FROM HATTING SUSER FOLLOW R621 TO N11, TURN RIGHT STLE BYPASS FOLLOW N11 TO VOLKSRUS (ST FROM DAN PIENAAR STREET TURN LEFT INTO L STREET TURN STREET TURN RIGHT (C), FROM BOTHA STREET TURN LEFT INTO L EFT INTO KROG STREET TURN LEFT INTO L EFT INTO KROG STREET, FROM KROG STRE NGSTAD, FOLLOW R23 PASS BALFOUR, FOL	ILSON A STR LOW I SPRU ONTO OW R: OVILI NNES SIMEF TREE COM STREE STREE HANN PSTOI ILSON COM F SPRU N11, F (LAINC SPRU OMBA ET EZ LOW	R68, FROM R68 TURN RIGHT INTO R621, JIT FOLLOW R621 TO DANNHAUSER, FROM N11 FOLLOW N11 TO NEWCASTLE, FROM 34 TO MEMEL, FOLLOW R34 TO VREDE, ERS, FROM VILLERS TURN RIGHT ONTO N3, SBURG, FROM N3 TURN LEFT ONTO M2, FROM RT ROAD (M31) FOLLOW INTO END STREET, ET, FROM ANDERSON STREET TO NUGGET MISSIONER STREET (R24), FROM EET (M9), FROM RISSIK STREET (M9) TURN EET TURN LEFT INTO WANDERERS, FROM NESBURG RAILWAY STATION TAXI RANK. NE STREET, DUNDEE, FROM WILSON STREET RA STREET, DUNDEE, FROM WILSON STREET NA STREET TURN RIGHT INTO R33 POMEROY, N STREET, DUNDEE, FROM WILSON STREET AND STREET TURN RIGHT INTO R621 JIT FOLLOW R621 TO DANNHAUSER, FROM FOLLOW N11TO NEWCASTLE BYPASS, FROM GSNEK STREET), FROM LAINGSNEK STREET REET TURN RIGHT INTO DAN PIENAAR STREET R23 FOLLOW R23 TO STANDERTON (BOTHA AARD STREET, FROM LOMBAARD STREET XIT STANDERTON ON R23 FOLLOW R23 PAS
12.3	STREET		51), FR	ROM SIEMERT ROAD (M31) FOLLOW INTO END
	FROM P HELPME INTO VIC	OMEROY TAXI RANK (SHEPSTONE STREET KAAR, FOLLOW R33 TO WILSON STREET, D	ÚNDE	IN LEFT ONTO R33 FOLLOW R33 TO EE, FROM WILSON STREET (R68) TURN RIGHT (R68) TURN LEFT INTO TAXI RANK OFF LOCAL

MUNICIPAL NOTICES • MUNISIPALE KENNISGEWINGS

MUNICIPAL NOTICE 5 OF 2018

NDWEDWE LOCAL MUNICIPALITY

MUNICIPAL PROPERY RATES BY-LAWS

PREAMBLE

WHEREAS section 229(1) of the Constitution requires a municipality to impose rates on property and surcharges on fees for the services provided by or on behalf of the municipality.

AND WHEREAS section 13 of the Municipal Systems Act read with section 162 of the Constitution require a municipality to promulgate municipal by-laws by publishing them in the gazette of the relevant province.

AND WHEREAS section 6 of the Local Government: Municipal Property Rates Act, 2004 requires a municipality to adopt by-laws to give effect to the implementation of its property rates policy; the by-laws may differentiate between the different categories of properties and different categories of owners of properties liable for the payment of rates;

NOW THEREFORE BE IT ENACTED by the Council of the Ndwedwe Municipality as follows:

1. **DEFINITIONS**

In this by-law, any word of expression to which a meaning has been assigned in the Local Government: Municipal Property Rates Act, 2004 (Act No. 6 of 2004), shall bear the same meaning unless the context indicates otherwise.

"Municipality" means Ndwedwe Municipality;

"**Property Rates Act**" means the Local Government: Municipal Property Rates Act, 2004 (Act No. 6 of 2004);

"**Rates Policy**" means the policy on the levying of rates on rateable properties of the Ndwedwe Municipality, contemplated in chapter 2 of the Municipal Property Rates Act.

2. OBJECTS

The object of this by-law is to give effect to the implementation of the Rates Policy as contemplated in section 6 of the Municipal Property Rates Act.

3. ADOPTION AND IMPLEMENTATION OF RATES POLICY

- 3.1 The Municipality shall adopt and implement its Rates Policy consistent with the Municipal Property Rates Act on the levying of rates on rateable property within the jurisdiction of the municipality; and
- 3.2 The Municipality shall not be entitled to levy rates other than in terms of its Rates Policy.

4. CONTENTS OF RATES POLICY

The Rates Policy shall, inter alia:

- 4.1 Apply to all rates levied by the Municipality pursuant to the adoption of its Annual Budget;
- 4.2 Comply with the requirements for:
 - 4.2.1. the adoption and contents of a rates policy specified in section 3 of the Act;
 - 4.2.2. the process of community participation specified in section 4 of the Act; and
 - 4.2.3. the annual review of a Rates Policy specified in section 5 of the Act.
- 4.3. Provide for principles, criteria and implementation measures that are consistent with the Municipal Property Rates Act for the levying of rates which the Council may adopt; and
- 4.4. Provide for enforcement mechanisms that are consistent with the Municipal Property Rates Act and the Local Government: Municipal Systems Act, 2000 (Act No. 32 of 2000).

5. ENFORCEMENT OF THE RATES POLICY

The Municipality's Rates Policy shall be enforced through the Credit Control and Debt Collection Policy and any further enforcement mechanisms stipulated in the Act and the Municipality's Rates Policy.

6. SHORT TITLE AND COMMENCEMENT

This By-law is called the Municipal Property Rates By-law, and takes effect on 1 July 2017.



NDWEDWE LOCAL MUNICIPALITY UMASIPALA WASENDWEDWE

Notice

02 June 2017

PUBLIC NOTICE

NDWEDWE LOCAL MUNICIPALITY

RESOLUTION LEVYING PROPERTY RATES FOR THE FINANCIAL YEAR 1 JULY 2017 TO 30 JUNE 2018

Notice is hereby given in terms of section 14(1) and (2) of the Local Government: Municipal Property Rates Act, 2004; that the Council resolved by way of council resolution number NDW 17/05/2016: , to levy the rates on property reflected in the schedule below with effect from 1 July 2017.

Category of property	Cent amount in the Rand rate determined
	for the relevant property category
Residential property	0.040513 cents in a rand
Business and commercial property	0.050669 cents in a rand
Agricultural property	0.010156 cents in a rand
Farm Residential	0.040513 cents in a rand
Industrial property	0.050669 cent in a rand
Public service infrastructure	0.00000 cent in a rand
Municipal property	0.010156 cents in a rand
State Owned	0.010156 cents in a rand
Special Purpose	0.010156 cents in a rand
Institutional	0.010156 cents in a rand

Full details of the Council resolution and rebates, reduction and exclusion specific to each category of owners of properties or owners of a specific category of properties as determined through criteria in the municipality's rates policy are available for inspection on the municipality's, website (www.ndwedwe.gov.za) and all public libraries.

NAME: TP CELE

DESIGNATION: MUNICIPAL MANAGER

Private Bag x 503 Ndwedwe, 4342 KwaZulu-Natal Republic of South Africa Tel: (032) 532 5000 Fax: (032) 532 5031 (032) 532 5032 E-mail: mm@ndwedwe.gov.za

MUNICIPAL NOTICE 6 OF 2018

INKOSI LANGALIBALELE LOCAL MUNICIPALITY

KWAZULU-NATAL SPATIAL PLANNING AND LAND USE MANAGEMENT ACT, 2013 (SPLUMA) (ACT NO. 16 OF 2013).

INKOSI LANGALIBALELE MUNICIPALITY SPATIAL PLANNING AND LAND USE MANAGEMENT BY-LAW, 2017: APPOINTMENT OF MEMBERS TO THE INKOSI LANGALIBALELE LOCAL MUNICIPALITY MUNICIPAL PLANNING TRIBUNAL

In terms of 8 of the Inkosi Langalibalele Municipality Spatial Planning and Land Use Management By-law, 2017 read with section 35(1) of the Spatial Planning and Land Use Management Act, 2013 (Act No. 16 of 2013) the Inkosi Langalibalele Local Municipality has appointed the following persons as members of the Inkosi Langalibalele Local Municipality Municipal Planning Tribunal (MPT) for a period of five (5) years from date of this notice —

Mr. E.H Dladla	General Manager: Economic Development and Planning
	(Chairperson)
Mrs. S Zwane	General Manager: Technical Services (Deputy
	Chairperson)
Mr. B.S Msimango	IDP Manager
Miss. N.Z Miya	Town Planner
Miss. Z.N Mathenjwa	Town Planner Technician
Mr. F. Shaik	Housing Manager
MrJ.B Jacobs	Building Control officer
Mr. N Gabela	Building Inspector
Mrs. N.G Shezi	Civil Technician
Miss. N Malinga	Uthukela District Municipality Town Planner
Miss. N. Mbhele	Legal Advisor
Mr. P. Govender	Department of Rural Development and Land Reform
	Professional Planner
Mr. W.B Janse van Rensberg	Department of Rural Development and Land Reform
	Professional Planner

P.S MKHIZE MUNICIPAL MANAGER INKOSI LANGALIBALELE LOCAL MUNICIPALITY

This gazette is also available free online at www.gpwonline.co.za

Printed by and obtainable from the Government Printer, Bosman Street, Private Bag X85, Pretoria, 0001. Contact Centre Tel: 012-748 6200. eMail: info.egazette@gpw.gov.za Publications: Tel: (012) 748 6053, 748 6061, 748 6065