

# KwaZulu-Natal Province KwaZulu-Natal Province Isifundazwe saKwaZulu-Natali

## Provincial Gazette • Provinsiale Koerant • Igazethi Yesifundazwe

(Registered at the post office as a newspaper) • (As 'n nuusblad by die poskantoor geregistreer) (Irejistiwee njengephephandaba eposihhovisi)

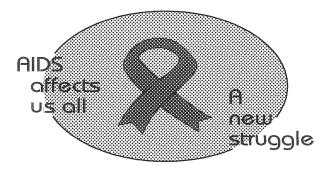
#### **PIETERMARITZBURG**

Vol. 13

11 APRIL 2019 11 APRIL 2019 11 KUMBASA 2019 No. 2066

# Part 1 of 2

# We all have the power to prevent AIDS



Prevention is the cure

AIDS HEWUNE

0800 012 322

DEPARTMENT OF HEALTH

N.B. The Government Printing Works will not be held responsible for the quality of "Hard Copies" or "Electronic Files" submitted for publication purposes





#### **IMPORTANT NOTICE:**

THE GOVERNMENT PRINTING WORKS WILL NOT BE HELD RESPONSIBLE FOR ANY ERRORS THAT MIGHT OCCUR DUE TO THE SUBMISSION OF INCOMPLETE / INCORRECT / ILLEGIBLE COPY.

No future queries will be handled in connection with the above.

#### **CONTENTS**

		Gazette No.	Page No.
	GENERAL NOTICES • ALGEMENE KENNISGEWINGS		
13	Umhlabuyalingana Municipality Planning and Land Use Management By-law, 2016: Remainder of Portion 12 or Reserve No. 14 No. 15834 HV	2066	11
	PROVINCIAL NOTICES • PROVINSIALE KENNISGEWINGS		
46	Local Government Municipal Property Rates Act (6/2004): Public notice calling for inspection of Supplementary Valuation Roll 5 and lodging of objections	2066	12
47	Local Government: Municipal Property Rates Act (6/2004): Ubuhlebezwe Municipality: Calling for inspection of supplementary valuation roll no. 1 and lodging of objections	2066	13
14	Road Carrier Permits: KwaZulu-Natal	2066	14
	MUNICIPAL NOTICES • MUNISIPALE KENNISGEWINGS		
34	Local Government: Municipal Property Rates Act (6/2004): Notice calling for the inspection of 2019-2024  General Valuation Roll	2066	160
36	Spatial Planning and Land Use Management Act (16/2013): Appointment of members to the Inkosi	0066	161
37	Langalibalele Local Municipality	2066	161
	By-laws	2066	162

# Closing times for ORDINARY WEEKLY AND STATE OF S

The closing time is **15:00** sharp on the following days:

- > 24 December 2018, Thursday for the issue of Thursday 03 January 2019
- > 03 January, Thursday for the issue of Thursday 10 January 2019
- ▶ 10 January, Thursday for the issue of Thursday 17 January 2019
- ➤ 17 January, Thursday for the issue of Thursday 24 January 2019
- 24 January, Thursday for the issue of Thursday 31 January 2019
- ➤ 31 January, Thursday for the issue of Thursday 07 February 2019
- > 07 February, Thursday for the issue of Thursday 14 February 2019
- ➤ 14 February, Thursday for the issue of Thursday 21 February 2019
- 21 February, Thursday for the issue of Thursday 28 February 2019
- ➤ 28 February, Thursday for the issue of Thursday 07 March 2019
- 07 March, Thursday for the issue of Thursday 14 March 2019
- ➤ 14 March, Thursday for the issue of Thursday 21 March 2019
- > 20 March, Wednesday for the issue of Thursday 28 March 2019
- 28 March, Tuesday for the issue of Thursday 04 April 2019
- 04 April, Thursday for the issue of Thursday 11 April 2019
- ➤ 11 April, Thursday for the issue of Thursday 18 April 2019
- ➤ 16 April, Tuesday for the issue of Thursday 25 April 2019
- > 24 April, Wednesday for the issue of Thursday 02 May 2019
- 02 May, Thursday for the issue of Thursday 09 May 2019
- > 09 May, Thursday for the issue of Thursday 16 May 2019
- ➤ 16 May, Thursday for the issue of Thursday 23 May 2019
- 23 May, Thursday for the issue of Thursday 30 May 2019
- > 30 May, Thursday for the issue of Thursday 06 June 2019
- ➤ 06 June, Wednesday for the issue of Thursday 13 June 2019
- ➤ 12 June, Wednesday for the issue of Thursday 20 June 2019
- > 20 June, Thursday for the issue of Thursday 27 June 2019
- > 27 June, Thursday for the issue of Thursday 04 July 2019
- > 04 July, Thursday for the issue of Thursday 11 July 2019
- > 11 July, Thursday for the issue of Thursday 18 July 2019
- > 18 July, Thursday for the issue of Thursday 25 July 2019
- > 25 July, Thursday for the issue of Thursday 01 August 2019
- > 01 August, Friday for the issue of Thursday 08 August 2019
- ➤ 07 August, Wednesday for the issue of Thursday 15 August 2019
- 15 August, Thursday for the issue of Thursday 22 August 2019
- ➤ 22 August, Thursday for the issue of Thursday 29 August 2019
- ➤ 29 August, Thursday for the issue of Thursday 05 September 2019
- 05 September, Thursday for the issue of Thursday 12 September 2019
- ➤ 12 September, Thursday for the issue of Thursday 19 September 2019
- > 18 September, Wednesday for the issue of Thursday 26 September 2019
- ➤ 26 September, Thursday for the issue of Thursday 03 October 2019
- ➤ 03 October, Thursday for the issue of Thursday 10 October 2019
- ➤ 10 October, Thursday for the issue of Thursday 17 October 2019
- > 17 October, Thursday for the issue of Thursday 24 October 2019
- ➤ 24 October, Thursday for the issue of Thursday 31 October 2019
- ➤ 31 October, Thursday for the issue of Thursday 07 November 2019
- ➤ 07 November, Thursday for the issue of Thursday 14 November 2019
- ➤ 14 November, Thursday for the issue of Thursday 21 November 2019
- ➤ 21 November, Thursday for the issue of Thursday 28 November 2019
- 28 November, Thursday for the issue of Thursday 05 December 2019
   05 December, Thursday for the issue of Thursday 12 December 2019
- ➤ 11 December, Wednesday for the issue of Thursday 19 December 2019
- ➤ 18 December, Wednesday for the issue of Thursday 26 December 2019

# **LIST OF TARIFF RATES**

## FOR PUBLICATION OF NOTICES

#### **COMMENCEMENT: 1 APRIL 2018**

#### **NATIONAL AND PROVINCIAL**

Notice sizes for National, Provincial & Tender gazettes 1/4, 2/4, 3/4, 4/4 per page. Notices submitted will be charged at R1008.80 per full page, pro-rated based on the above categories.

Pricing for National, Provincial - Variable Priced Notices							
Notice Type	Page Space	New Price (R)					
Ordinary National, Provincial	1/4 - Quarter Page	252.20					
Ordinary National, Provincial	2/4 - Half Page	504.40					
Ordinary National, Provincial	3/4 - Three Quarter Page	756.60					
Ordinary National, Provincial	4/4 - Full Page	1008.80					

#### **EXTRA-ORDINARY**

All Extra-ordinary National and Provincial gazette notices are non-standard notices and attract a variable price based on the number of pages submitted.

The pricing structure for National and Provincial notices which are submitted as **Extra ordinary submissions** will be charged at R3026.32 per page.

The **Government Printing Works** (**GPW**) has established rules for submitting notices in line with its electronic notice processing system, which requires the use of electronic *Adobe* Forms. Please ensure that you adhere to these guidelines when completing and submitting your notice submission.

#### CLOSING TIMES FOR ACCEPTANCE OF NOTICES

- 1. The Government Gazette and Government Tender Bulletin are weekly publications that are published on Fridays and the closing time for the acceptance of notices is strictly applied according to the scheduled time for each gazette.
- 2. Please refer to the Submission Notice Deadline schedule in the table below. This schedule is also published online on the Government Printing works website <a href="https://www.gpwonline.co.za">www.gpwonline.co.za</a>

All re-submissions will be subject to the standard cut-off times.

All notices received after the closing time will be rejected.

Government Gazette Type	Publication Frequency	Publication Date	Submission Deadline	Cancellations Deadline
National Gazette	Weekly	Friday	Friday 15h00 for next Friday	Tuesday, 15h00 - 3 working days prior to publication
Regulation Gazette	Weekly	Friday	Friday 15h00 for next Friday	Tuesday, 15h00 - 3 working days prior to publication
Petrol Price Gazette	Monthly	Tuesday before 1st Wednesday of the month	One day before publication	1 working day prior to publication
Road Carrier Permits	Weekly	Friday	Thursday 15h00 for next Friday	3 working days prior to publication
Unclaimed Monies (Justice, Labour or Lawyers)	January / September 2 per year	Last Friday	One week before publication	3 working days prior to publication
Parliament (Acts, White Paper, Green Paper)	As required	Any day of the week	None	3 working days prior to publication
Manuals	Bi- Monthly	2nd and last Thursday of the month	One week before publication	3 working days prior to publication
State of Budget (National Treasury)	Monthly	30th or last Friday of the month	One week before publication	3 working days prior to publication
Extraordinary Gazettes	As required	Any day of the week	Before 10h00 on publication date	Before 10h00 on publication date
Legal Gazettes A, B and C	Weekly	Friday	One week before publication	Tuesday, 15h00 - 3 working days prior to publication
Tender Bulletin	Weekly	Friday	Friday 15h00 for next Friday	Tuesday, 15h00 - 3 working days prior to publication
Gauteng	Weekly	Wednesday	Two weeks before publication	3 days <b>after</b> submission deadline
Eastern Cape	Weekly	Monday	One week before publication	3 working days prior to publication
Northern Cape	Weekly	Monday	One week before publication	3 working days prior to publication
North West	Weekly	Tuesday	One week before publication	3 working days prior to publication
KwaZulu-Natal	Weekly	Thursday	One week before publication	3 working days prior to publication
Limpopo	Weekly	Friday	One week before publication	3 working days prior to publication
Mpumalanga	Weekly	Friday	One week before publication	3 working days prior to publication

Government Gazette Type	Publication Frequency	Publication Date	Submission Deadline	Cancellations Deadline
Gauteng Liquor License Gazette	Monthly	Wednesday before the First Friday of the month	Two weeks before publication	3 working days <b>after</b> submission deadline
Northern Cape Liquor License Gazette	Monthly	First Friday of the month	Two weeks before publication	3 working days <b>after</b> submission deadline
National Liquor License Gazette	Monthly	First Friday of the month	Two weeks before publication	3 working days <b>after</b> submission deadline
Mpumalanga Liquor License Gazette	Bi-Monthly	Second & Fourth Friday	One week before publication	3 working days prior to publication

#### EXTRAORDINARY GAZETTES

3. Extraordinary Gazettes can have only one publication date. If multiple publications of an Extraordinary Gazette are required, a separate Z95/Z95Prov Adobe Forms for each publication date must be submitted.

#### Notice Submission Process

- 4. Download the latest *Adobe* form, for the relevant notice to be placed, from the **Government Printing Works** website <u>www.gpwonline.co.za</u>.
- 5. The *Adobe* form needs to be completed electronically using *Adobe Acrobat / Acrobat Reader*. Only electronically completed *Adobe* forms will be accepted. No printed, handwritten and/or scanned *Adobe* forms will be accepted.
- 6. The completed electronic *Adobe* form has to be submitted via email to <a href="mailto:submit.egazette@gpw.gov.za">submit.egazette@gpw.gov.za</a>. The form needs to be submitted in its original electronic *Adobe* format to enable the system to extract the completed information from the form for placement in the publication.
- 7. Every notice submitted **must** be accompanied by an official **GPW** quotation. This must be obtained from the *eGazette* Contact Centre.
- 8. Each notice submission should be sent as a single email. The email **must** contain **all documentation relating to a particular notice submission**.
  - 8.1. Each of the following documents must be attached to the email as a separate attachment:
    - 8.1.1. An electronically completed *Adobe* form, specific to the type of notice that is to be placed.
      - 8.1.1.1. For National *Government Gazette* or *Provincial Gazette* notices, the notices must be accompanied by an electronic Z95 or Z95Prov *Adobe* form
      - 8.1.1.2. The notice content (body copy) **MUST** be a separate attachment.
    - 8.1.2. A copy of the official **Government Printing Works** quotation you received for your notice. (Please see Quotation section below for further details)
    - 8.1.3. A valid and legible Proof of Payment / Purchase Order: **Government Printing Works** account customer must include a copy of their Purchase Order. **Non-Government Printing Works** account customer needs to submit the proof of payment for the notice
    - 8.1.4. Where separate notice content is applicable (Z95, Z95 Prov and TForm 3, it should **also** be attached as a separate attachment. (*Please see the Copy Section below, for the specifications*).
    - 8.1.5. Any additional notice information if applicable.

- 9. The electronic *Adobe* form will be taken as the primary source for the notice information to be published. Instructions that are on the email body or covering letter that contradicts the notice form content will not be considered. The information submitted on the electronic *Adobe* form will be published as-is.
- To avoid duplicated publication of the same notice and double billing, Please submit your notice ONLY ONCE.
- 11. Notices brought to **GPW** by "walk-in" customers on electronic media can only be submitted in *Adobe* electronic form format. All "walk-in" customers with notices that are not on electronic *Adobe* forms will be routed to the Contact Centre where they will be assisted to complete the forms in the required format.
- 12. Should a customer submit a bulk submission of hard copy notices delivered by a messenger on behalf of any organisation e.g. newspaper publisher, the messenger will be referred back to the sender as the submission does not adhere to the submission rules.

#### **Q**UOTATIONS

- 13. Quotations are valid until the next tariff change.
  - 13.1. Take note: GPW's annual tariff increase takes place on 1 April therefore any quotations issued, accepted and submitted for publication up to 31 March will keep the old tariff. For notices to be published from 1 April, a quotation must be obtained from GPW with the new tariffs. Where a tariff increase is implemented during the year, GPW endeavours to provide customers with 30 days' notice of such changes.
- 14. Each quotation has a unique number.
- 15. Form Content notices must be emailed to the eGazette Contact Centre for a quotation.
  - 15.1. The *Adobe* form supplied is uploaded by the Contact Centre Agent and the system automatically calculates the cost of your notice based on the layout/format of the content supplied.
  - 15.2. It is critical that these *Adobe* Forms are completed correctly and adhere to the guidelines as stipulated by **GPW**.

#### 16. APPLICABLE ONLY TO GPW ACCOUNT HOLDERS:

- 16.1. **GPW** Account Customers must provide a valid **GPW** account number to obtain a quotation.
- 16.2. Accounts for GPW account customers must be active with sufficient credit to transact with GPW to submit notices.
  - 16.2.1. If you are unsure about or need to resolve the status of your account, please contact the GPW Finance Department prior to submitting your notices. (If the account status is not resolved prior to submission of your notice, the notice will be failed during the process).

#### 17. APPLICABLE ONLY TO CASH CUSTOMERS:

- 17.1. Cash customers doing **bulk payments** must use a **single email address** in order to use the **same proof of payment** for submitting multiple notices.
- 18. The responsibility lies with you, the customer, to ensure that the payment made for your notice(s) to be published is sufficient to cover the cost of the notice(s).
- 19. Each quotation will be associated with one proof of payment / purchase order / cash receipt.
  - 19.1. This means that the quotation number can only be used once to make a payment.

#### COPY (SEPARATE NOTICE CONTENT DOCUMENT)

- 20. Where the copy is part of a separate attachment document for Z95, Z95Prov and TForm03
  - 20.1. Copy of notices must be supplied in a separate document and may not constitute part of any covering letter, purchase order, proof of payment or other attached documents.

The content document should contain only one notice. (You may include the different translations of the same notice in the same document).

20.2. The notice should be set on an A4 page, with margins and fonts set as follows:

Page size = A4 Portrait with page margins: Top = 40mm, LH/RH = 16mm, Bottom = 40mm; Use font size: Arial or Helvetica 10pt with 11pt line spacing;

Page size = A4 Landscape with page margins: Top = 16mm, LH/RH = 40mm, Bottom = 16mm; Use font size: Arial or Helvetica 10pt with 11pt line spacing;

#### CANCELLATIONS

- 21. Cancellation of notice submissions are accepted by GPW according to the deadlines stated in the table above in point 2. Non-compliance to these deadlines will result in your request being failed. Please pay special attention to the different deadlines for each gazette. Please note that any notices cancelled after the cancellation deadline will be published and charged at full cost.
- 22. Requests for cancellation must be sent by the original sender of the notice and must accompanied by the relevant notice reference number (N-) in the email body.

#### **A**MENDMENTS TO NOTICES

23. With effect from 01 October 2015, **GPW** will not longer accept amendments to notices. The cancellation process will need to be followed according to the deadline and a new notice submitted thereafter for the next available publication date.

#### REJECTIONS

- 24. All notices not meeting the submission rules will be rejected to the customer to be corrected and resubmitted. Assistance will be available through the Contact Centre should help be required when completing the forms. (012-748 6200 or email <a href="mailto:info.egazette@gpw.gov.za">info.egazette@gpw.gov.za</a>). Reasons for rejections include the following:
  - 24.1. Incorrectly completed forms and notices submitted in the wrong format, will be rejected.
  - 24.2. Any notice submissions not on the correct Adobe electronic form, will be rejected.
  - 24.3. Any notice submissions not accompanied by the proof of payment / purchase order will be rejected and the notice will not be processed.
  - 24.4. Any submissions or re-submissions that miss the submission cut-off times will be rejected to the customer. The Notice needs to be re-submitted with a new publication date.

#### **APPROVAL OF NOTICES**

- 25. Any notices other than legal notices are subject to the approval of the Government Printer, who may refuse acceptance or further publication of any notice.
- 26. No amendments will be accepted in respect to separate notice content that was sent with a Z95 or Z95Prov notice submissions. The copy of notice in layout format (previously known as proof-out) is only provided where requested, for Advertiser to see the notice in final Gazette layout. Should they find that the information submitted was incorrect, they should request for a notice cancellation and resubmit the corrected notice, subject to standard submission deadlines. The cancellation is also subject to the stages in the publishing process, i.e. If cancellation is received when production (printing process) has commenced, then the notice cannot be cancelled.

#### GOVERNMENT PRINTER INDEMNIFIED AGAINST LIABILITY

- 27. The Government Printer will assume no liability in respect of—
  - 27.1. any delay in the publication of a notice or publication of such notice on any date other than that stipulated by the advertiser;
  - 27.2. erroneous classification of a notice, or the placement of such notice in any section or under any heading other than the section or heading stipulated by the advertiser;
  - 27.3. any editing, revision, omission, typographical errors or errors resulting from faint or indistinct copy.

#### LIABILITY OF ADVERTISER

28. Advertisers will be held liable for any compensation and costs arising from any action which may be instituted against the Government Printer in consequence of the publication of any notice.

#### **C**USTOMER INQUIRIES

Many of our customers request immediate feedback/confirmation of notice placement in the gazette from our Contact Centre once they have submitted their notice – While **GPW** deems it one of their highest priorities and responsibilities to provide customers with this requested feedback and the best service at all times, we are only able to do so once we have started processing your notice submission.

**GPW** has a 2-working day turnaround time for processing notices received according to the business rules and deadline submissions.

Please keep this in mind when making inquiries about your notice submission at the Contact Centre.

- 29. Requests for information, quotations and inquiries must be sent to the Contact Centre ONLY.
- Requests for Quotations (RFQs) should be received by the Contact Centre at least 2 working days before the submission deadline for that specific publication.

#### PAYMENT OF COST

- 31. The Request for Quotation for placement of the notice should be sent to the Gazette Contact Centre as indicated above, prior to submission of notice for advertising.
- 32. Payment should then be made, or Purchase Order prepared based on the received quotation, prior to the submission of the notice for advertising as these documents i.e. proof of payment or Purchase order will be required as part of the notice submission, as indicated earlier.
- 33. Every proof of payment must have a valid **GPW** quotation number as a reference on the proof of payment document.
- 34. Where there is any doubt about the cost of publication of a notice, and in the case of copy, an enquiry, accompanied by the relevant copy, should be addressed to the Gazette Contact Centre, **Government Printing Works**, Private Bag X85, Pretoria, 0001 email: info.egazette@gpw.gov.za before publication.
- 35. Overpayment resulting from miscalculation on the part of the advertiser of the cost of publication of a notice will not be refunded, unless the advertiser furnishes adequate reasons why such miscalculation occurred. In the event of underpayments, the difference will be recovered from the advertiser, and future notice(s) will not be published until such time as the full cost of such publication has been duly paid in cash or electronic funds transfer into the **Government Printing Works** banking account.
- 36. In the event of a notice being cancelled, a refund will be made only if no cost regarding the placing of the notice has been incurred by the **Government Printing Works**.
- 37. The **Government Printing Works** reserves the right to levy an additional charge in cases where notices, the cost of which has been calculated in accordance with the List of Fixed Tariff Rates, are subsequently found to be excessively lengthy or to contain overmuch or complicated tabulation.

#### Proof of publication

- 38. Copies of any of the *Government Gazette* or *Provincial Gazette* can be downloaded from the **Government Printing Works** website <a href="https://www.gpwonline.co.za">www.gpwonline.co.za</a> free of charge, should a proof of publication be required.
- 39. Printed copies may be ordered from the Publications department at the ruling price. The **Government Printing Works** will assume no liability for any failure to post or for any delay in despatching of such *Government Gazette*(s)

#### **GOVERNMENT PRINTING WORKS CONTACT INFORMATION**

Physical Address:Postal Address:GPW Banking Details:Government Printing WorksPrivate Bag X85Bank: ABSA Bosman Street149 Bosman StreetPretoriaAccount No.: 405 7114 016Pretoria0001Branch Code: 632-005

For Gazette and Notice submissions: Gazette Submissions: E-mail: <a href="mailto:submit.egazette@gpw.gov.za">submit.egazette@gpw.gov.za</a>
For queries and quotations, contact: Gazette Contact Centre: E-mail: <a href="mailto:info.egazette@gpw.gov.za">info.egazette@gpw.gov.za</a>

Tel: 012-748 6200

Contact person for subscribers: Mrs M. Toka: E-mail: subscriptions@gpw.gov.za

**Tel:** 012-748-6066 / 6060 / 6058

Fax: 012-323-9574

### GENERAL NOTICES • ALGEMENE KENNISGEWINGS

#### **NOTICE 13 OF 2019**

#### **UMHLABUYALINGANA MUNICIPALITY**

NOTICE IN TERMS OF SECTION 53(1) OF THE UMHLABUYALINGANA MUNICIPALITY PLANNING AND LAND USE MANAGEMENT BY-LAW, 2016: LEASE 16 ON THE REMAINDER OF PORTION 12 OF RESERVE NO. 14 NO. 15834 HV, KZN PROVINCE

I, Matthys Johannes Loubser of Citiplan Town and Regional Planners, being the authorized agent of the lessee of Lease 16, hereby give notice in terms of the provisions of Section 53(1) of the Umhlabuyalingana Municipality Planning and Land Use Management By-law, 2016 that I have applied in terms of Section 22(1)(c) of the mentioned By-law for permission for a shopping mall on Lease 16 on the Remainder of Portion 12 of Reserve No. 14 No. 15834 HV to the Umhlabuyalingana Municipality.

The property is situated in the north-western quadrant of the intersection of the Hluhluwe – Manguzi (R22) and the Jozini – Sodwana Bay Roads (P447).

The public is hereby invited to submit objection(s) and/or comment(s), including the grounds for such objection(s) and/or comment(s) with full contact details, without which the Municipality cannot correspond with the person or body submitting the objection(s) and/or comment(s), to be lodged with, or made in writing to: The Municipal Manager, Umhlabuyalingana Municipality, R22 Manguzi Main Road, Kwangwanase, or Private Bag X901, Kwangwanase 3973, Tel: 035 – 592 0680 from 11 April 2019 until 16 May 2019.

All relevant documents relating to the application will be open for inspection during normal office hours at the offices of the said Municipality.

Address of applicant: PO Box 11199, Wierda Park South 0057

Email address: citiplan@vodamail.co.za Cell phone number: 082 4145 321

11-18

#### UMASIPALA UMHLABUYALINGANA

ISAZISO NGOKWESIGATSHANA 53(1) SOMTHETHO KA-2016 WEZOKUHLELA NOKUSETSHENZISWA KOMHLABA KAMASIPALA UMHLABUYALINGANA: IMVUME 16 YOKUSETSHENZISWA KOMHLABA ESIZENI 12 ESIYINGXENYE YESIZA 14 KUMHLABA 15834 HV, KUSIFUNDAZWE SAKWAZULU-NATALI

Mina uJohannes Loubser weCitiplan Town and Regional Planners, engigunyazwe umninimvume 16 yesiza, ngifaka isaziso ngokwesigatshana 53(1) somthetho ka-2016 kamasipala Umhlabuyalingana okungumthetho wezokuhlela nokusetshenziswa komhlaba, isaziso sokuthi sengifake isicelo kumasipala uMhlabuyalingana, isicelo sokwakhiwa kwenxanxathela yezitolo (shopping mall) ngaphansi kwesigatshana 22(1)(c) somthetho obalulwe ngenhla.

Isiza okumayelana naso sisenyakatho-ntshonalanga empambana migwaqo: oya eHluhluwe naseManguze (R22) noya eJozini naseSodwana Bay (P447).

Umphakathi uyaziswa kumbe uyamenywa ukuthi ungabhala iziphakamiso noma ukuphikisa lesisicelo bese obhalayo ebeka isizathu noma izizathu zesiphakamiso noma ukuphikisa kwakhe kanye nemininingwane yakhe yonke bese kuthunyelwa kumasipala: The Manager, Umhlabuyalingana Municipality, R22 Manguzi Main Road, KwaNgwanase noma ku The Manager, Umhlabuyalingana Municipality, Private Bag X901, KwaNgwanase, 3973, kusukela ngomhlaka 11 April 2019 kuya kumhlaka 16 May 2019.

Onke amabhuku amayelana balesicelo avulelekile emphakathini, azoba semahovisi kamasipala Umkhanyakude eManguze ngezikhathi ezijwayelekile zokusebenza.

Ikheli likamfaki sicelo: PO Box 11199, Wierda Park South 0057

Email address: citiplan@vodamail.co.za Cell phone number: 082 4145 321

11-18

#### Provincial Notices • Provinsiale Kennisgewings

#### **PROVINCIAL NOTICE 46 OF 2019**



#### **UMVOTI MUNICIPALITY**

# PUBLIC NOTICE CALLING FOR INSPECTION OF SUPPLEMENTARY VALUATION ROLL 5 AND LODGING OF OBJECTIONS

Notice is hereby given in terms of Section 49(1) (a) (i) of the Local Government Municipal Property Rates Act, of 2004 (Act No.6 of 2004), hereinafter referred to as the "Act", that the supplementary valuation roll for the period ending 30 June 2019 for the financial year 2018/2019 is open for public inspection at the Municipal offices. King Dinizulu/Bell Street from the **01**<sup>st</sup> **April 2019 until the 30 April 2019**.

An invitation is hereby given in terms of section 49(1)(a)(ii) of the Act that any owner of property or other person who desires to, should lodge an objection with the Municipal Manager in respect of any matter reflected in, or omitted from the Valuation Roll within the abovementioned period.

Attention is specifically drawn to the fact that in terms of section 50(2) of the Act an objection must be in relation to a specific individual property and not against the Valuation Roll as such. The prescribed forms for the lodging of an objection are obtainable at the Municipal Offices.


The completed objection forms must be addressed to: The Municipal Manager and handed in at the Umvoti Municipal office, King Dinizulu /Bell street or sent by registered post to

P.O Box 71, Greytown, 3250 and must be received by the close of business, 30 April 2019.

For enquiries please telephone: Mr V Ori 033-4139143.

MRS TN NGIBA MUNICIPAL MANAGER P.O. BOX 71 GREYTOWN, 3250 **NOTICE NO: 4389** 

#### **PROVINCIAL NOTICE 47 OF 2019**



# WUNICIPALITY MUNICIPAL NOTICE

## **PUBLIC NOTICE**

# CALLING FOR INSPECTION OF SUPPLEMENTARY VALUATION ROLL NO.1 AND LODGING OF OBJECTIONS.

Notice is hereby given in terms of Section 49(1)(a)(i) of the Local Government Municipal Property Rates Act, of 2004 (Act No.6 of 2004), hereinafter referred to as the "Act", that the supplementary valuation roll no.1 for the financial years 1 July 2018 to 30 June 2023 is open for public inspection at the municipal offices (Rates Department), 29 Margaret, Ixopo, and Thusong Centre in Highflats during office hours from 08:00 to 16:00 Monday to Friday from *01 April 2019 to 15 May 2019*.

Notice is hereby given in terms of Section 49(1)(c) of the Act that the Municipal Manager serve, by ordinary mail or, if appropriate, in accordance with Section 115 of the Municipal Systems Act, on every owner of property listed in the valuation roll a copy of the notice referred to above together with an extract of the valuation roll pertaining to that owner's property.

For enquiries please contact 039 834 7700 or e-mail: mpmbatha@ubuhlebezwe.gov.za

MR G SINEKE MUNICIPAL MANAGER UBUHLEBEZWE MUNICIPALITY PO BOX 132 IXOPO 3276

12.4

**BHOOLAS TO GATEWAY** 

THE SAME ROUTE.



**GAZETTE** 

LGKZNG48-2019-MAR

**REGION: ALL** 

Gazette Number: LGKZNG48-2019-MAR 1) **Application Number: APP0047250** 2) 3) Applicant: JS MANZI 4) Applicant Address: **ID NO.** 5904045787080 D11 NGOME ROAD Association: BHOOLAS TAXI ASSOCIATION KWA MASHU, DURBAN KWA ZULU NATAL 4360 Existing Licence Holder: NOT APPLICABLE **Existing Licence Holder Address:** 5) 6) **ID NO. NOT APPLICABLE** NOT APPLICABLE Type of application: ADD AUTHORISATIONS/ROUTES **Operating Licence Number:** 7) 8) LGKZN1403000144 Vehicle Type: MINIBUS 1 X 15 (SEATED) + 0 (STANDING) 9) 10) 11) Region: GREATER NORTH 12.1 BHOOLAS TO CORNUBIA INDUSTRIAL FROM BHOOLAS TAXI RANK, TO INDUSTRIAL PARK ROAD, PICK AND DROP, LEFT TO M25, PICK AND DROP, PROCEED AND TURN LEFT R102, INTO CHRIS HANI ROAD, RIGHT TO SYRINGA ROAD, PICK UP PASSENGERS, LEFT TO BELLA DONNA, PICK UP PASSENGER, RIGHT TO CRASSULLA, RETURN ALONG CRASSULA, AND TURN RIGHT TO BELLA DONNA, PICK UP PASSENGERS, LEFT TO OTTO ROAD, PICK UP PASSENGERS, INTO JG CHAMPION ROAD, (M26), PICK UP AND DROP PASSENGERS, RIGHT TO INDUSTRIAL PARK ROAD AND THEN TURN RIGHT INTO BHOOLAS TAXI RANK. 12.2 BHOOLAS TO LA LUCIA FROM BHOOLAS TAXI RANK, RIGHT TO INDUSTRIAL PARK ROAD, PICK UP PASSENGERS, LEFT AND JOIN M25, LEFT TO R102, RIGHT TO OLD NORTH COAST ROAD, LEFT TO SNEEZWOOOD ROAD, LEFT TO SAGE WOOD LANE, RIGHT TO UMHLANGA ROCKS DRIVE, RIGHT TO ADDISON DRIVE, RIGHT TO WILLIAM CAMPBELL DRIVE LEFT TO ARMSTRONG AVENUE INTO LA LUCIA TAXI RANK AND RETURN ON THE SAME ROUTE 12.3 BHOOLAS TO UMHLANGA ROCKS FROM BHOOLAS TAXI RANK, RIGHT TO INDUSTRIAL PARK ROAD, LEFT TO M25, LEFT TO N2, RIGHT TO M41, OFF-RAMP AND TURN LEFT TO M12, INTO THE TRAFFIC CIRCLE, RIGHT TO UMHLANGA ROCKS DRIVE, LEFT TO LAGOON DRIVE, INTO TANAGER WAY TAXI RANK AND RETURN ON THE SAME ROUTE.

FROM BHOOLAS TAXI RANK, RIGHT TO INDUSTRIAL PARK ROAD, LEFT TO M25, LEFT TO N2, RIGHT TO M41, OFF RAMP TO MILLENNIUM ROAD AND TURN LEFT TO GATEWAY TAXI RANK AND RETURN ON



LGKZNG48-2019-MAR

**REGION: ALL** 

1) **Application Number: APP0047253** 

Applicant: K NAIDOO 3) ID NO. 5007135023083

**Association: BHOOLAS TAXI ASSOCIATION** 

**Applicant Address:** 4)

P O BOX 1298 **VERULAM** KWAZULU NATAL

4339

2)

8)

5) Existing Licence Holder: NOT APPLICABLE

**ID NO. NOT APPLICABLE** 

6) **Existing Licence Holder Address:** 

**Operating Licence Number:** 

Gazette Number: LGKZNG48-2019-MAR

NOT APPLICABLE

LGKZN1403000880

Type of application: ADD AUTHORISATIONS/ROUTES 7)

10) 1 X 15 (SEATED) + 0 (STANDING)

Vehicle Type: MINIBUS 11) Region: GREATER NORTH

9)

12.1 BHOOLAS TO CORNUBIA INDUSTRIAL

> FROM BHOOLAS TAXI RANK, TO INDUSTRIAL PARK ROAD, PICK AND DROP, LEFT TO M25, PICK AND DROP, PROCEED AND TURN LEFT R102, INTO CHRIS HANI ROAD, RIGHT TO SYRINGA ROAD, PICK UP PASSENGERS, LEFT TO BELLA DONNA, PICK UP PASSENGER, RIGHT TO CRASSULLA, RETURN ALONG CRASSULA, AND TURN RIGHT TO BELLA DONNA, PICK UP PASSENGERS, LEFT TO OTTO ROAD, PICK UP PASSENGERS, INTO JG CHAMPION ROAD, (M26), PICK UP AND DROP PASSENGERS, RIGHT TO INDUSTRIAL PARK ROAD AND THEN TURN RIGHT INTO BHOOLAS TAXI RANK.

12.2 BHOOLAS TO LA LUCIA

> FROM BHOOLAS TAXI RANK, RIGHT TO INDUSTRIAL PARK ROAD, PICK UP PASSENGERS, LEFT AND JOIN M25, LEFT TO R102, RIGHT TO OLD NORTH COAST ROAD, LEFT TO SNEEZWOODD ROAD, LEFT TO SAGE WOOD LANE, RIGHT TO UMHLANGA ROCKS DRIVE, RIGHT TO ADDISON DRIVE, RIGHT TO WILLIAM CAMPBELL DRIVE LEFT TO ARMSTRONG AVENUE INTO LA LUCIA TAXI RANK AND RETURN ON THE SAME ROUTE

12.3 BHOOLAS TO UMHLANGA ROCKS

> FROM BHOOLAS TAXI RANK, RIGHT TO INDUSTRIAL PARK ROAD, LEFT TO M25, LEFT TO N2, RIGHT TO M41, OFF-RAMP AND TURN LEFT TO M12, INTO THE TRAFFIC CIRCLE, RIGHT TO UMHLANGA ROCKS DRIVE, LEFT TO LAGOON DRIVE, INTO TANAGER WAY TAXI RANK AND RETURN ON THE SAME ROUTE.

12.4 **BHOOLAS TO GATEWAY** 

> FROM BHOOLAS TAXI RANK, RIGHT TO INDUSTRIAL PARK ROAD, LEFT TO M25, LEFT TO N2, RIGHT TO M41, OFF RAMP TO MILLENNIUM ROAD AND TURN LEFT TO GATEWAY TAXI RANK AND RETURN ON THE SAME ROUTE.



LGKZNG48-2019-MAR

**REGION: ALL** 

1) Application Number: APP0047256 2) Gazette Number: LGKZNG48-2019-MAR

3) Applicant: WM MHLONGO ID NO. 6102105564080

**Association: BHOOLAS TAXI ASSOCIATION** 

4) Applicant Address: 55 THIRD AVENUE ASHLEY, PINETOWN KWAZULU-NATAL

3610

Existing Licence Holder: NOT APPLICABLE 6) Existing Licence Holder Address:

**ID NO.** NOT APPLICABLE NOT APPLICABLE

7) Type of application: ADD AUTHORISATIONS/ROUTES 8) Operating Licence Number: LGKZN1403001746

) Vehicle Type: NOT AVAILABLE 10) 1 X 15 (SEATED) + 0 (STANDING)

11) Region: GREATER NORTH

12.1 BHOOLAS TO CORNUBIA INDUSTRIAL

FROM BHOOLAS TAXI RANK, TO INDUSTRIAL PARK ROAD, PICK AND DROP, LEFT TO M25, PICK AND DROP, PROCEED AND TURN LEFT R102, INTO CHRIS HANI ROAD, RIGHT TO SYRINGA ROAD, PICK UP PASSENGERS, LEFT TO BELLA DONNA, PICK UP PASSENGER, RIGHT TO CRASSULLA, RETURN ALONG CRASSULA, AND TURN RIGHT TO BELLA DONNA, PICK UP PASSENGERS, LEFT TO OTTO ROAD, PICK UP PASSENGERS, INTO JG CHAMPION ROAD, (M26), PICK UP AND DROP PASSENGERS, RIGHT TO INDUSTRIAL PARK ROAD AND THEN TURN RIGHT INTO BHOOLAS TAXI RANK.

12.2 BHOOLAS TO LA LUCIA

FROM BHOOLAS TAXI RANK, RIGHT TO INDUSTRIAL PARK ROAD, PICK UP PASSENGERS, LEFT AND JOIN M25, LEFT TO R102, RIGHT TO OLD NORTH COAST ROAD, LEFT TO SNEEZWOOOD ROAD, LEFT TO SAGE WOOD LANE, RIGHT TO UMHLANGA ROCKS DRIVE, RIGHT TO ADDISON DRIVE, RIGHT TO WILLIAM CAMPBELL DRIVE LEFT TO ARMSTRONG AVENUE INTO LA LUCIA TAXI RANK AND RETURN ON THE SAME ROUTE.

12.3 BHOOLAS TO UMHLANGA ROCKS

FROM BHOOLAS TAXI RANK, RIGHT TO INDUSTRIAL PARK ROAD, LEFT TO M25, LEFT TO N2, RIGHT TO M41, OFF-RAMP AND TURN LEFT TO M12, INTO THE TRAFFIC CIRCLE, RIGHT TO UMHLANGA ROCKS DRIVE, LEFT TO LAGOON DRIVE, INTO TANAGER WAY TAXI RANK AND RETURN ON THE SAME ROUTE.

12.4 BHOOLAS TO GATEWAY

FROM BHOOLAS TAXI RANK, RIGHT TO INDUSTRIAL PARK ROAD, LEFT TO M25, LEFT TO N2, RIGHT TO M41, OFF RAMP TO MILLENNIUM ROAD AND TURN LEFT TO GATEWAY TAXI RANK AND RETURN ON THE SAME ROUTE.



LGKZNG48-2019-MAR

**REGION: ALL** 

1) **Application Number: APP0047257** 

> Applicant: WM MHLONGO ID NO. 6102105564080

3)

9)

**Association: BHOOLAS TAXI ASSOCIATION** 

2) Gazette Number: LGKZNG48-2019-MAR

4) **Applicant Address:** 55 THIRD AVENUE ASHLEY, PINETOWN KWAZULU-NATAL

5) Existing Licence Holder: NOT APPLICABLE

**ID NO. NOT APPLICABLE** 

**Existing Licence Holder Address:** 6)

NOT APPLICABLE

7) Type of application: ADD AUTHORISATIONS/ROUTES **Operating Licence Number:** LGKZN1403001719

Vehicle Type: MINIBUS 11) Region: GREATER NORTH 10) 1 X 15 (SEATED) + 0 (STANDING)

12.1 BHOOLAS TO CORNUBIA INDUSTRIAL

> FROM BHOOLAS TAXI RANK, TO INDUSTRIAL PARK ROAD, PICK AND DROP, LEFT TO M25, PICK AND DROP, PROCEED AND TURN LEFT R102, INTO CHRIS HANI ROAD, RIGHT TO SYRINGA ROAD, PICK UP PASSENGERS, LEFT TO BELLA DONNA, PICK UP PASSENGER, RIGHT TO CRASSULLA, RETURN ALONG CRASSULA, AND TURN RIGHT TO BELLA DONNA, PICK UP PASSENGERS, LEFT TO OTTO ROAD, PICK UP PASSENGERS, INTO JG CHAMPION ROAD, (M26), PICK UP AND DROP PASSENGERS, RIGHT TO INDUSTRIAL PARK ROAD AND THEN TURN RIGHT INTO BHOOLAS TAXI RANK.

8)

12.2 BHOOLAS TO LA LUCIA

> FROM BHOOLAS TAXI RANK, RIGHT TO INDUSTRIAL PARK ROAD, PICK UP PASSENGERS, LEFT AND JOIN M25, LEFT TO R102, RIGHT TO OLD NORTH COAST ROAD, LEFT TO SNEEZWOOOD ROAD, LEFT TO SAGE WOOD LANE, RIGHT TO UMHLANGA ROCKS DRIVE, RIGHT TO ADDISON DRIVE, RIGHT TO WILLIAM CAMPBELL DRIVE LEFT TO ARMSTRONG AVENUE INTO LA LUCIA TAXI RANK AND RETURN ON THE SAME ROUTE.

12.3 BHOOLAS TO UMHLANGA ROCKS

> FROM BHOOLAS TAXI RANK, RIGHT TO INDUSTRIAL PARK ROAD, LEFT TO M25, LEFT TO N2, RIGHT TO M41, OFF-RAMP AND TURN LEFT TO M12, INTO THE TRAFFIC CIRCLE, RIGHT TO UMHLANGA ROCKS DRIVE, LEFT TO LAGOON DRIVE, INTO TANAGER WAY TAXI RANK AND RETURN ON THE SAME ROUTE.

12.4 **BHOOLAS TO GATEWAY** 

> FROM BHOOLAS TAXI RANK, RIGHT TO INDUSTRIAL PARK ROAD, LEFT TO M25, LEFT TO N2, RIGHT TO M41, OFF RAMP TO MILLENNIUM ROAD AND TURN LEFT TO GATEWAY TAXI RANK AND RETURN ON THE SAME ROUTE.



LGKZNG48-2019-MAR

**REGION: ALL** 

1) Application Number: APP0100073

Applicant: AB BIYASE ID NO. 7206260391087

Association: PINETOWN TAXI OWNERS ASSOC.( HILL

STREET)

3)

5) Existing Licence Holder: NOT APPLICABLE

**ID NO. NOT APPLICABLE** 

2) Gazette Number: LGKZNG48-2019-MAR

4) Applicant Address:
A700 KWADABEKA T/SHIP
CWEBEZELA RD
KWA-ZULU NATAL

3602

6) Existing Licence Holder Address:

NOT APPLICABLE

7) Type of application: ADD AUTHORISATIONS/ROUTES

, ,,

9) Vehicle Type: MINIBUS

8) Operating Licence Number:

LGKZN1503001310

**10)** 1 X 15 (SEATED) + 0 (STANDING)

11) Region: DURBAN WEST

12.1 PINETOWN TO WESTVILLE PRISON

FROM PINETOWN HILL STREET TAXI RANK RIGHT TO ANDERSON ROAD, LEFT TO OLD MAIN ROAD, RIGHT TO STAPLETON ROAD, LEFT TO M13, INTO N3, OFF RAMP TO AND TURN RIGHT TO SPINE ROAD, RIGHT TO ACCESS ROAD, TO WESTVILLE PRISON AND RETURN ON THE SAME ROUTE TO PINETOWN HILL STREET TAXI RANK.

12.2 PINETOWN TO WESTMEAD INDUSTRIAL AREA.

ROUTE 4: FROM PINETOWN HILL STREET TAXI RANK RIGHT TO ANDERSON ROAD LEFT TO OLD MAIN ROAD RIGHT TO GILLITS ROAD PROCEEDING AND SETTING DOWN PASSENGERS ON THE INDUSTRIES PROCEED TO MOTALA FARM WHICH IS SITUATED ALONG FACTORIES PICK UP AND SET DOWN PASSENGERS DOWN TO ALEXANDER ROAD TO EDGEWOOD COLLEGE RETURN TO OLD MAIN ROAD RIGHT TO ANDERSON ROAD LEFT TO STANFIELD LANE TO PINETOWN HILL STREET TAXI RANK.

12.3 PINETOWN TO RK KHAN HOSPITAL

FROM PINETOWN HILL STREET TAXI RANK INTO ANDERSON ROAD TURN RIGHT OLD MAIN ROAD LEFT TO SIDE ROAD LEADING TO THE INTERSECTION OF ST JOHNS AVENUE, TURN RIGHT ON ST JOHN AVENUE JOINING M7 OFF RAMP AND TURN RIGHT OT HANS DETTMAN ROAD, LEFT TO HIGGINSON HIGHWAY, LEFT TO WESTCLIFFE OFF RAMP LEFT TO RK KHAN CIRCLE, AND TURN RIGHT TO RANK NO.109 OPPOSITE RK KHAN HOSPITAL AND RETURN ON THE SAME ROUTE TO PINETOWN HILL STREET TAXI RANK.

ALTERNATIVE ROUTE:

FROM PINETOWN HILL STREET TAXI RANK TURN RIGHT TO ANDERSON ROAD, RIGHT TO OLD MAIN ROAD, RIGHT TO STAPLETON ROAD, LEFT TO UNDERWOOD ROAD, RIGHT TO LIMPUS ROAD, INTO HANS DETTMAN ROAD, LEFT TO HIGGINSON HIGHWAY, LEFT TO WESTCLIFFE OFF RAMP, LEFT TO RK KHAN CIRCLE, RIGHT TO RANK 109 OPPOSITE RK KHAN HOSPITAL AND RETURN ON THE SAME ROUTE TO PINETOWN HILL STREET TAXI RANK.

12.4 PINETOWN TO PAVILION SHOPPING CENTRE

FROM PINETOWN HILL STREET TAXI RANK TURN RIGHT TO ANDERSON ROAD, LEFT TO OLD MAIN ROAD, LEFT TO M13, INTO N3, OFF RAMP TO AND TURN RIGHT TO SPINE ROAD LEFT TO PAVILION SHOPPING CENTRE AND RETURN THE SAME ROUTE TO PINETOWN HILL STREET TAXI RANK. ALTERNATIVE ROUTE

PINETOWN TO PAVILION SHOPPING CENTRE



LGKZNG48-2019-MAR

**REGION: ALL** 

1) Application Number: APP0100122

Applicant: AB MBAMBO ID NO. 5910055777085

Association: PINETOWN TAXI OWNERS ASSOC.( HILL

STREET)

3)

9)

4) Applicant Address:

P.O. BOX 11374 ASHDOWN

PIETERMARITZBURG KWA-ZULU NATAL

3605

2)

8)

5) Existing Licence Holder: NOT APPLICABLE

**ID NO. NOT APPLICABLE** 

6) Existing Licence Holder Address:

Gazette Number: LGKZNG48-2019-MAR

NOT APPLICABLE

7) Type of application: ADD AUTHORISATIONS/ROUTES

Operating Licence Number: LGKZN1503000100

LGKZN15030

**10)** 1 X 15 (SEATED) + 0 (STANDING)

11) Region: DURBAN WEST

Vehicle Type: MINIBUS

12.1 PINETOWN TO WESTVILLE PRISON

FROM PINETOWN HILL STREET TAXI RANK RIGHT TO ANDERSON ROAD, LEFT TO OLD MAIN ROAD, RIGHT TO STAPLETON ROAD, LEFT TO M13, INTO N3, OFF RAMP TO AND TURN RIGHT TO SPINE ROAD, RIGHT TO ACCESS ROAD, TO WESTVILLE PRISON AND RETURN ON THE SAME ROUTE TO PINETOWN HILL STREET TAXI RANK.

12.2 PINETOWN TO WESTMEAD INDUSTRIAL AREA.

ROUTE 4: FROM PINETOWN HILL STREET TAXI RANK RIGHT TO ANDERSON ROAD LEFT TO OLD MAIN ROAD RIGHT TO GILLITS ROAD PROCEEDING AND SETTING DOWN PASSENGERS ON THE INDUSTRIES PROCEED TO MOTALA FARM WHICH IS SITUATED ALONG FACTORIES PICK UP AND SET DOWN PASSENGERS DOWN TO ALEXANDER ROAD TO EDGEWOOD COLLEGE RETURN TO OLD MAIN ROAD RIGHT TO ANDERSON ROAD LEFT TO STANFIELD LANE TO PINETOWN HILL STREET TAXI RANK.

12.3 PINETOWN TO RK KHAN HOSPITAL

FROM PINETOWN HILL STREET TAXI RANK INTO ANDERSON ROAD TURN RIGHT OLD MAIN ROAD LEFT TO SIDE ROAD LEADING TO THE INTERSECTION OF ST JOHNS AVENUE, TURN RIGHT ON ST JOHN AVENUE JOINING M7 OFF RAMP AND TURN RIGHT OT HANS DETTMAN ROAD, LEFT TO HIGGINSON HIGHWAY, LEFT TO WESTCLIFFE OFF RAMP LEFT TO RK KHAN CIRCLE, AND TURN RIGHT TO RANK NO.109 OPPOSITE RK KHAN HOSPITAL AND RETURN ON THE SAME ROUTE TO PINETOWN HILL STREET TAXI RANK, ALTERNATIVE ROUTE:

FROM PINETOWN HILL STREET TAXI RANK TURN RIGHT TO ANDERSON ROAD, RIGHT TO OLD MAIN ROAD, RIGHT TO STAPLETON ROAD, LEFT TO UNDERWOOD ROAD, RIGHT TO LIMPUS ROAD, INTO HANS DETTMAN ROAD, LEFT TO HIGGINSON HIGHWAY, LEFT TO WESTCLIFFE OFF RAMP, LEFT TO RK KHAN CIRCLE, RIGHT TO RANK 109 OPPOSITE RK KHAN HOSPITAL AND RETURN ON THE SAME ROUTE TO PINETOWN HILL STREET TAXI RANK.

12.4 PINETOWN TO PAVILION SHOPPING CENTRE

FROM PINETOWN HILL STREET TAXI RANK TURN RIGHT TO ANDERSON ROAD, LEFT TO OLD MAIN ROAD, LEFT TO M13, INTO N3, OFF RAMP TO AND TURN RIGHT TO SPINE ROAD LEFT TO PAVILION SHOPPING CENTRE AND RETURN THE SAME ROUTE TO PINETOWN HILL STREET TAXI RANK. ALTERNATIVE ROUTE

PINETOWN TO PAVILION SHOPPING CENTRE



LGKZNG48-2019-MAR

**REGION: ALL** 

Gazette Number: LGKZNG48-2019-MAR

1) Application Number: APP0100124

Applicant: AB MBAMBO ID NO. 5910055777085

Association: PINETOWN TAXI OWNERS ASSOC.( HILL

STREET)

3)

4) Applicant Address:

P.O. BOX 11374 ASHDOWN

PIETERMARITZBURG KWA-ZULU NATAL

3605

2)

8)

5) Existing Licence Holder: NOT APPLICABLE

ID NO. NOT APPLICABLE

6) Existing Licence Holder Address:

NOT APPLICABLE

7) Type of application: ADD AUTHORISATIONS/ROUTES

**Operating Licence Number:** LGKZN1503001628

9) Vehicle Type: MINIBUS

10) 1 X 15 (SEATED) + 0 (STANDING)

11) Region: DURBAN WEST

12.1 PINETOWN TO WESTVILLE PRISON

FROM PINETOWN HILL STREET TAXI RANK RIGHT TO ANDERSON ROAD, LEFT TO OLD MAIN ROAD, RIGHT TO STAPLETON ROAD, LEFT TO M13, INTO N3, OFF RAMP TO AND TURN RIGHT TO SPINE ROAD, RIGHT TO ACCESS ROAD, TO WESTVILLE PRISON AND RETURN ON THE SAME ROUTE TO PINETOWN HILL STREET TAXI RANK.

12.2 PINETOWN TO WESTMEAD INDUSTRIAL AREA.

ROUTE 4: FROM PINETOWN HILL STREET TAXI RANK RIGHT TO ANDERSON ROAD LEFT TO OLD MAIN ROAD RIGHT TO GILLITS ROAD PROCEEDING AND SETTING DOWN PASSENGERS ON THE INDUSTRIES PROCEED TO MOTALA FARM WHICH IS SITUATED ALONG FACTORIES PICK UP AND SET DOWN PASSENGERS DOWN TO ALEXANDER ROAD TO EDGEWOOD COLLEGE RETURN TO OLD MAIN ROAD RIGHT TO ANDERSON ROAD LEFT TO STANFIELD LANE TO PINETOWN HILL STREET TAXI RANK.

12.3 PINETOWN TO RK KHAN HOSPITAL

FROM PINETOWN HILL STREET TAXI RANK INTO ANDERSON ROAD TURN RIGHT OLD MAIN ROAD LEFT TO SIDE ROAD LEADING TO THE INTERSECTION OF ST JOHNS AVENUE, TURN RIGHT ON ST JOHN AVENUE JOINING M7 OFF RAMP AND TURN RIGHT OT HANS DETTMAN ROAD, LEFT TO HIGGINSON HIGHWAY, LEFT TO WESTCLIFFE OFF RAMP LEFT TO RK KHAN CIRCLE, AND TURN RIGHT TO RANK NO.109 OPPOSITE RK KHAN HOSPITAL AND RETURN ON THE SAME ROUTE TO PINETOWN HILL STREET TAXI RANK,

ALTERNATIVE ROUTE:

FROM PINETOWN HILL STREET TAXI RANK TURN RIGHT TO ANDERSON ROAD, RIGHT TO OLD MAIN ROAD, RIGHT TO STAPLETON ROAD, LEFT TO UNDERWOOD ROAD, RIGHT TO LIMPUS ROAD, INTO HANS DETTMAN ROAD, LEFT TO HIGGINSON HIGHWAY, LEFT TO WESTCLIFFE OFF RAMP, LEFT TO RK KHAN CIRCLE, RIGHT TO RANK 109 OPPOSITE RK KHAN HOSPITAL AND RETURN ON THE SAME ROUTE TO PINETOWN HILL STREET TAXI RANK.

12.4 PINETOWN TO PAVILION SHOPPING CENTRE

FROM PINETOWN HILL STREET TAXI RANK TURN RIGHT TO ANDERSON ROAD, LEFT TO OLD MAIN ROAD, LEFT TO M13, INTO N3, OFF RAMP TO AND TURN RIGHT TO SPINE ROAD LEFT TO PAVILION SHOPPING CENTRE AND RETURN THE SAME ROUTE TO PINETOWN HILL STREET TAXI RANK. ALTERNATIVE ROUTE

PINETOWN TO PAVILION SHOPPING CENTRE



LGKZNG48-2019-MAR

**REGION: ALL** 

1) Application Number: APP0100289

3) Applicant: NP VILAKAZI ID NO. 7801045501081

**Association: NOT AVAILABLE** 

2) Gazette Number: LGKZNG48-2019-MAR

4) Applicant Address:

A 1205 DLAMAHLAHLA ROAD

NTUZUMA T/SHIP

DURBAN

KWA-ZULU NATAL

4359

5) Existing Licence Holder: NOT APPLICABLE

**ID NO. NOT APPLICABLE** 

6) Existing Licence Holder Address:

NOT APPLICABLE

7) Type of application: NEW OPERATING LICENCE 8) Operating Licence Number: NOTAVAILABLE

9) Vehicle Type: OTHER 10) 1 X 14 (SEATED) + 0 (STANDING)

11) Region: DURBAN WEST

12.1 SCHOLARS AND THEIR PERSONAL EFFECTS:

NO.A1205 DLAMAHLAHLA ROAD TO MANDLETHU PRIMARY SCHOOL

THE VEHICLE STARTS AT HOME HOUSE NO.A1205 DLAMAHLAHLA ROAD IN LINDELANI NTUZUMA TOWNSHIP PROCEED TO PICK UP 2 LEARNERS AT HOUSE NO.A416 KHANGELA ROAD THEM MAKE A UTURN CARRY ON STRAIGHT FOLLOWING THE ROAD THEN TURN LEFT TO NTUZUMA MAIN ROAD AND TURNLEFT AGAIN TO DUKUZA MAIN ROAD TO PICK UP 4 LEARNERS AT HOUSE NO.A2249 THD225 THEN TURN BACK TO JOIN NEW ROAD THEN PROCEED STRAIGHT AND TURN LEFT TO NEW ROAD THEN TURN RIGHT TO SHOSHOLOZA STREET TO PICK UP 3 LEARNERS AT HOUSE NO.D137 THEN TURN AROUND TO JOIN NEW ROAD THEN TURN RIGHT TO KHOTHAMA ROAD TO PICK UP 5 LEARNERS AT HOUSE NO.D225 THEN TURN BACK TO NEW ROAD THEN GO STRAIGHT TO NTUZUMA MAIN ROAD THEN TURN LEFT TO PICK UP 2 LEARNERS AT HOUSE NO.02185 THEN PROCEED TO DROP OFF 9 LEARNERS AT HOUSE NO.D2555 THEN PROCEED STRAIGHT WITH 62 STREET 120630TO PICK UP 5 LEARNERS AT HOUSE NO.D347 THEN GO STRAIGHT TO PICK UP 1 LEARNERS AT HOUSE NO.D347 THEN GO STRAIGHT TO PICK UP 1 LEARNER AT HOUSE NO.D654 MAYEZA ROAD THEN GO STRAIGHT TO NEW ROAD THEN TURN LEFT INTO DUKUZA MAIN ROAD TO DROP OFF 7 LEARNERS AT SCELULWAZI PRIMARY SCHOOL THEN PROCEED STRAIGHT TO DROP OFF 8 LEARNERS AT MANDLETHU PRIMARY SCHOOL.

THEN GO BACK HOME TO PARK WAIT FOR SCHOOL DEPARTURE.

USE THE SAME ROUTE AFTERNOON WHEN PICKING UP LEARNERS FROM SCHOOL TO DROP THEM AT THEIR STATIONS.



LGKZNG48-2019-MAR

**REGION: ALL** 

1) Application Number: APP0100308

3) Applicant: NP VILAKAZI ID NO. 7801045501081

**Association: NOT AVAILABLE** 

2) Gazette Number: LGKZNG48-2019-MAR

4) Applicant Address:

A 1205 DLAMAHLAHLA ROAD

NTUZUMA T/SHIP

DURBAN

KWA-ZULU NATAL

4359

5) Existing Licence Holder: NOT APPLICABLE

**ID NO. NOT APPLICABLE** 

6) Existing Licence Holder Address:

NOT APPLICABLE

7) Type of application: NEW OPERATING LICENCE 8) Operating Licence Number: NOTAVAILABLE

9) Vehicle Type: OTHER 10) 1 X 0 (SEATED)

11) Region: DURBAN WEST

12.1 A1205 DLAMAHLAHLA ROAD LINDELANI SCHOLARS AND THEIR PERSONAL EFFECTS:

> FROM HOME HOUSE NO.A1205 DLAMAHLAHLA ROAD LINDELANI TOWNSHIP TO PICK UP 1 LEARNER AT HOUSE NO.A1151 THEN PROCEED TO PICK UP 1 TEARNER AT HOUSE NO.A1552 THEN GO STRAIGHT TO DUKUZA ROAD THEN TURN RIGHT GO STRAIGHT AND TURN LEFT TO MTHELEKISI ROAD TO PICK UP 3 LEARNERS AT HOUSE NO.C388 MTHELEKISI ROAD THEN TURN LEFT TO PICK UP 1 LEARNER AT HOUSE NO.C1713 INHLABA ROAD THEN PROCEED STRAIGHT TO PICK UP 2 LEARNERS AT HOUSE NO.C1775 THEN CARRY ON INTO HOSPITAL ROAD THEN TURN LEFT AND GO STRAIGHT TO PICK UP 2 LEARNERS AT HOUSE NO.C222THEN TURN LEFT CALIFONIA ROAD TO PICK UP 2LEARNERS AT HOUSE NO.C209 THEN PROCEED TO PICK UP 3 LEARNERS AT HOUSE NO.C203 THEN TURN LEFT TO LBHUCU ROAD THEN FOLLOW THE ROAD THEN TURN LEFT TO 9 &10 ROAD TO HILDA MAKHANYA TO DROP OFF THEN TURN BACK TO C SECTION TO PICK UP 4 LEARNERS AT HOUSE NO.C388 LBHUCU ROAD THEN PROCEED TO CALIFONIA ROAD TO PICKUP 2 LEARNERS AT C2951THEN PROCEED STRAIGHT ON THE SAME ROAD TO PICK UP 1 LEARNER AT HOUSE NO.C3320 THEN TURN BACK TO JOIN DUKUZA ROAD AND TURN RIGHT TO JOIN NEW ROAD TO PICK UP 2 LEARNERS AT HOUSE NO.D22554 THEN PROCEED TO PICK UP 2 LEARNERS AT HOUSE NO.D655 MAYEZA ROAD .THEN GO BACK TO JOIN NEW ROAD AND TURN RIGHT TO DUKUZA MAIN ROAD TO DROP OFF 9 LEARNERS AT SCELULWAZI PRIMARY SCHOOL THEN PROCEED TO DROP OFF ANOTHER 9 LEARNERS AT MANDLAKAZULU PRIMARY SCHOOL. THEN GO BACK HOME TO PARK WAITING FOR SCHOOL DEPARTURE

> USE THE SAME ROUTE AFTERNOON WHEN PICKING UP LEARNERS FROM SCHOOL TO DROP THEM AT THEIR STATION.



LGKZNG48-2019-MAR

**REGION: ALL** 

**Application Number: APP0100311** 

3) **Applicant: SE MABASO** ID NO. 7709165287086

**Association: NOT AVAILABLE** 

2) Gazette Number: LGKZNG48-2019-MAR

4) **Applicant Address:** 253 LIENEVA PAT MASHALI ROAD

> **PHOFNIX KWA-ZULU NATAL**

4068

5) Existing Licence Holder: NOT APPLICABLE 6) **Existing Licence Holder Address: NOT APPLICABLE** 

**ID NO. NOT APPLICABLE** 

7) Type of application: NEW OPERATING LICENCE 8) **Operating Licence Number: NOTAVAILABLE** 

9) Vehicle Type: OTHER 10) 1 X 0 (SEATED)

11) Region: DURBAN WEST

SCHOLARS AND THEIR PERSONAL EFFECTS: 12.1

NO.253 LIENERIA PAT MTSHALI ROAD TO REDFERN PRIMARY SCHOOL THE VEHICLE START AT HOUSE NO.253 LIENERIA PAT MTSHALI ROAD PHOENIX DRIVE STRAIGHT AND TURN LEFT UNNAMED ROAD STRAIGHT TO HOUSE NO.111 GENEVA PICK UP 3 LAERNERS AND THEN DRIVE STRAIGHT AND TURN RIGHT NEAR SOMALIAN TUCKSHOP AT HOUSE NO.133 AND PICK UP 2 LEARNERS AND THEN DRIVE STRAIGHT TO HOUSE NO.J279 PICK UP 2 LEARNERS PROCEED STRAIGHT AND TURN LEFT TO HOUSE NO.897 PICK UP 2 LEARNERS AND U-TURN TO UNNAMED ROAD AND THEN AT THE ROBOT DRIVE UP TO NEWTON C STRAIGHT TO HOUSE NO.C29 PICK UP 3 LEARNERS AND U-TURN TO UNNAMED ROAD PASS GANDI SETTLEMENT TAKE RIGHT TO GENEVA ROAD AND THEN CROSS FERNHAM ROAD TO WESTHAM ROAD STRAIGHT TO HIGHSTONE PRIMARY SCHOOL AND DROP OFF 8 LEARNERS AND TURN BACK TO FERNHAM ROAD TO WESTHAM ROAD BEFORE REACHING THE GARAGE I DROP OFF 5 LEARNERS AT REDFERN PRIMARY SCHOOL GO BACK HOME USING THE SAME ROUTE PARK AT HOME WAIT FOR SCHOOL DEPARTURE. USE THE SAME ROUTE IN THE AFTERNOON TO PICK UP LEARNERS AND DROP THEM OFF AT THEIR STATIONS.



LGKZNG48-2019-MAR

**REGION: ALL** 

1) Application Number: APP0100314

3) Applicant: MT SIBETA ID NO. 7011115822082

Association: NOT AVAILABLE

2) Gazette Number: LGKZNG48-2019-MAR

4) Applicant Address: A 2589

> LINDELANI T/SHIP NTUZUMA

**KWA-ZUILU NATAL** 

4359

5) Existing Licence Holder: NOT APPLICABLE

**ID NO. NOT APPLICABLE** 

6) Existing Licence Holder Address:

**NOT APPLICABLE** 

7) Type of application: NEW OPERATING LICENCE 8) Operating Licence Number: NOTAVAILABLE

9) Vehicle Type: OTHER 10) 1 X 13 (SEATED) + 0 (STANDING)

11) Region: DURBAN WEST

12.1 SCHOLARS AND THEIR PERSONAL EFFECTS:

NO.14 STREET 106445, LINDELANI TO BRYDENE PRIMARY SCHOOL

THE VEHICLE START AT HOME HOUSE NO.14 STREET 106445 LINDELANI GO TO DUKUZA ROAD TURN RIGHT TO PICK UP 4 CHILDREN AT HOUSE NO. A2502 THEN CONTINUE AND TURN RIGHT INTO MZUNGULU ROAD TO PICK UP 3 CHILDREN AT HOUSE NO.2561 THEN CONTINUE WITH SAME ROAD TO PICK UP 1 CHILD AT HOUSE NO.A1591 GO BACK TO DUKUZA ROAD TURN RIGHT INTO MDUBU ROAD PICK UP 2 CHILDREN AT HOUSE NO.A8095 THEN CONTINUE BACK TO DUKUZA ROAD ONTO SIYABANGENA ROAD TO PICK UP 1 CHILD AT HOUSE NO.D650 THEN CONTINUE ON THE SAME ROAD TO PICK UP 3 CHILDREN AT HOUSE NO.D702 THEN TURN BACK INTO DUKUZA ROAD TURN RIGHT NTUZUMA MAIN ROAD TURN RIGHT INTO KHANGELA ROAD TURN LEFT INTO NODWENGU BACK TO NTUZUMA MAIN ROAD TO DROP OFF 4 CHILDREN AT CASTLE HILL PROCEED TO DRUM CASTLE ROAD TO DROP OFF 7 CHILDREN AT PARKVILLE PRIMARY SCHOOL.

THEN GO BACK HOME TO PARK WAIT FOR SCHOOL DEPARTURE.

USE THE SAME ROUTE IN AFTERNOON WHEN PICKING UP CHILDREN FROM SCHOOLS TO DROP EACH LEARNER AT THEIR STATION.

2)

4)

8)



GAZETTE

LGKZNG48-2019-MAR

**REGION: ALL** 

Gazette Number: LGKZNG48-2019-MAR

**Operating Licence Number: NOTAVAILABLE** 

UMZINYATHI ROAD PIESANG RIVER

1) **Application Number: APP0100389** 

**Applicant: NM NXELE** 3) ID NO. 6907030449086

**Association: NOT AVAILABLE** 

5) Existing Licence Holder: NOT APPLICABLE

**ID NO. NOT APPLICABLE** 

6) **Existing Licence Holder Address:** 

NOT APPLICABLE

**Applicant Address:** 

Type of application: NEW OPERATING LICENCE 7)

**10)** 1 X 0 (SEATED)

4359

Vehicle Type: OTHER 11) Region: DURBAN CENTRAL

9)

12.1 FROM A234 UMZINYATHI ROAD (SCHOLAR SERVICES)

SCHOLARS AND THEIR PERSONAL EFFECTS:

THE VEHICHLE START AT HOME, HOUSE NO A234 UMZINYATHI ROAD THEN TURN LEFT TO UMZINYATHI ROAD DRIVE STRAIGHT PASS T-JUNCTION THAN TURN LEFT AND PICK UP 2 CHILDREN AT HOUSE NO.42, NANDA GLEBE AND DRIVE STRAIGHT SHORTLY AND PICK UP 2 CHILDREN AT HOUSE NO.40 NANDA GLEBE THEN DRIVE STRAIGHT TO UNNAMED ROAD AND PICK UP 3 CHILDREN AT HOUSE NO.44 NANDA GLEBE THAN PROCEED SHORTLY AND TURN LEFT THEN PROCEED AND PICK UP 3 AT HOUSE NO.2022 NANDA GLEBE THEN PROCEED AND PICK UP 2 CHILDREN AT HOUSE NO.2027 NANDA GLEBE THEN,DRIVE STRAIGHT ON UNNAMED ROAD JOIN DRYWOOK THEN PICK UP 3 CHILDREN AT HOUSE NO.321. THEN FROM DRYWOOK DRIVE STRAIGHT USING CURNICK NDLOVU HIGHWAY ROAD THEN TURN LEFT AT BESTER TURN LEFT JOIN PHEONIX HIGHWAY AND DROP OFF 4 CHILDREN AT FERNDALE COMBINE SCHOOL THAN DRIVE TO REDFAN PRIMARY SCHOOL AND DROP OFF 3 CHILDREN, THEN GO BACK TO HEAVENFORD HIGH SCHOOL THEN DROP OFF 3 CHILDREN THEN DRIVE AND DROP OFF 5 CHILDREN AT SUNFORD PRIMARY SCHOOLAND DRIVE TO PARK THE VEHICLE AT PHEONIX PLAZA.



LGKZNG48-2019-MAR

**REGION: ALL** 

Gazette Number: LGKZNG48-2019-MAR

1) Application Number: APP0100725

Applicant: AB MBAMBO ID NO. 5910055777085

Association: PINETOWN TAXI OWNERS ASSOC.( HILL

STREET)

3)

4) Applicant Address:

P.O. BOX 11374

ASHDOWN PIETERMARITZBURG

KWA-ZULU NATAL

3605

2)

8)

5) Existing Licence Holder: NOT APPLICABLE

**ID NO. NOT APPLICABLE** 

6) Existing Licence Holder Address:

NOT APPLICABLE

7) Type of application: ADD AUTHORISATIONS/ROUTES

**Operating Licence Number:** LGKZN1503000099

9) Vehicle Type: MINIBUS

**10)** 1 X 21 (SEATED) + 0 (STANDING)

11) Region: DURBAN WEST

12.1 PINETOWN TO WESTVILLE PRISON

FROM PINETOWN HILL STREET TAXI RANK RIGHT TO ANDERSON ROAD, LEFT TO OLD MAIN ROAD, RIGHT TO STAPLETON ROAD, LEFT TO M13, INTO N3, OFF RAMP TO AND TURN RIGHT TO SPINE ROAD, RIGHT TO ACCESS ROAD, TO WESTVILLE PRISON AND RETURN ON THE SAME ROUTE TO PINETOWN HILL STREET TAXI RANK.

12.2 PINETOWN TO WESTMEAD INDUSTRIAL AREA.

ROUTE 4: FROM PINETOWN HILL STREET TAXI RANK RIGHT TO ANDERSON ROAD LEFT TO OLD MAIN ROAD RIGHT TO GILLITS ROAD PROCEEDING AND SETTING DOWN PASSENGERS ON THE INDUSTRIES PROCEED TO MOTALA FARM WHICH IS SITUATED ALONG FACTORIES PICK UP AND SET DOWN PASSENGERS DOWN TO ALEXANDER ROAD TO EDGEWOOD COLLEGE RETURN TO OLD MAIN ROAD RIGHT TO ANDERSON ROAD LEFT TO STANFIELD LANE TO PINETOWN HILL STREET TAXI RANK.

12.3 PINETOWN TO RK KHAN HOSPITAL

FROM PINETOWN HILL STREET TAXI RANK INTO ANDERSON ROAD TURN RIGHT OLD MAIN ROAD LEFT TO SIDE ROAD LEADING TO THE INTERSECTION OF ST JOHNS AVENUE, TURN RIGHT ON ST JOHN AVENUE JOINING M7 OFF RAMP AND TURN RIGHT OT HANS DETTMAN ROAD, LEFT TO HIGGINSON HIGHWAY, LEFT TO WESTCLIFFE OFF RAMP LEFT TO RK KHAN CIRCLE, AND TURN RIGHT TO RANK NO.109 OPPOSITE RK KHAN HOSPITAL AND RETURN ON THE SAME ROUTE TO PINETOWN HILL STREET TAXI RANK,

ALTERNATIVE ROUTE:

FROM PINETOWN HILL STREET TAXI RANK TURN RIGHT TO ANDERSON ROAD, RIGHT TO OLD MAIN ROAD, RIGHT TO STAPLETON ROAD, LEFT TO UNDERWOOD ROAD, RIGHT TO LIMPUS ROAD, INTO HANS DETTMAN ROAD, LEFT TO HIGGINSON HIGHWAY, LEFT TO WESTCLIFFE OFF RAMP, LEFT TO RK KHAN CIRCLE, RIGHT TO RANK 109 OPPOSITE RK KHAN HOSPITAL AND RETURN ON THE SAME ROUTE TO PINETOWN HILL STREET TAXI RANK.

12.4 PINETOWN TO PAVILION SHOPPING CENTRE

FROM PINETOWN HILL STREET TAXI RANK TURN RIGHT TO ANDERSON ROAD, LEFT TO OLD MAIN ROAD, LEFT TO M13, INTO N3, OFF RAMP TO AND TURN RIGHT TO SPINE ROAD LEFT TO PAVILION SHOPPING CENTRE AND RETURN THE SAME ROUTE TO PINETOWN HILL STREET TAXI RANK. ALTERNATIVE ROUTE

PINETOWN TO PAVILION SHOPPING CENTRE



LGKZNG48-2019-MAR

**REGION: ALL** 

1) Application Number: APP0101022

Applicant: BT SHEZI ID NO. 5901280594080

Association: PINETOWN TAXI OWNERS ASSOC.( HILL

STREET)

3)

2) Gazette Number: LGKZNG48-2019-MAR

4) Applicant Address: 20 JOHN ROSE DRIVE MARIANRIDGE KWAZULU-NATAL

3610

5) Existing Licence Holder: NOT APPLICABLE

**ID NO. NOT APPLICABLE** 

6) Existing Licence Holder Address: NOT APPLICABLE

7) Type of application: ADD AUTHORISATIONS/ROUTES 8) Operating Licence Number:

LGKZN1503000219

9) Vehicle Type: MINIBUS 10) 1 X 15 (SEATED) + 0 (STANDING)

11) Region: DURBAN WEST

12.1 PINETOWN TO WESTVILLE PRISON

FROM PINETOWN HILL STREET TAXI RANK RIGHT TO ANDERSON ROAD, LEFT TO OLD MAIN ROAD, RIGHT TO STAPLETON ROAD, LEFT TO M13, INTO N3, OFF RAMP TO AND TURN RIGHT TO SPINE ROAD, RIGHT TO ACCESS ROAD, TO WESTVILLE PRISON AND RETURN ON THE SAME ROUTE TO PINETOWN HILL STREET TAXI RANK.

12.2 PINETOWN TO WESTMEAD INDUSTRIAL AREA.

ROUTE 4: FROM PINETOWN HILL STREET TAXI RANK RIGHT TO ANDERSON ROAD LEFT TO OLD MAIN ROAD RIGHT TO GILLITS ROAD PROCEEDING AND SETTING DOWN PASSENGERS ON THE INDUSTRIES PROCEED TO MOTALA FARM WHICH IS SITUATED ALONG FACTORIES PICK UP AND SET DOWN PASSENGERS DOWN TO ALEXANDER ROAD TO EDGEWOOD COLLEGE RETURN TO OLD MAIN ROAD RIGHT TO ANDERSON ROAD LEFT TO STANFIELD LANE TO PINETOWN HILL STREET TAXI RANK.

12.3 PINETOWN TO RK KHAN HOSPITAL

FROM PINETOWN HILL STREET TAXI RANK INTO ANDERSON ROAD TURN RIGHT OLD MAIN ROAD LEFT TO SIDE ROAD LEADING TO THE INTERSECTION OF ST JOHNS AVENUE, TURN RIGHT ON ST JOHN AVENUE JOINING M7 OFF RAMP AND TURN RIGHT OT HANS DETTMAN ROAD, LEFT TO HIGGINSON HIGHWAY, LEFT TO WESTCLIFFE OFF RAMP LEFT TO RK KHAN CIRCLE, AND TURN RIGHT TO RANK NO.109 OPPOSITE RK KHAN HOSPITAL AND RETURN ON THE SAME ROUTE TO PINETOWN HILL STREET TAXI RANK,

ALTERNATIVE ROUTE:

FROM PINETOWN HILL STREET TAXI RANK TURN RIGHT TO ANDERSON ROAD, RIGHT TO OLD MAIN ROAD, RIGHT TO STAPLETON ROAD, LEFT TO UNDERWOOD ROAD, RIGHT TO LIMPUS ROAD, INTO HANS DETTMAN ROAD, LEFT TO HIGGINSON HIGHWAY, LEFT TO WESTCLIFFE OFF RAMP, LEFT TO RK KHAN CIRCLE, RIGHT TO RANK 109 OPPOSITE RK KHAN HOSPITAL AND RETURN ON THE SAME ROUTE TO PINETOWN HILL STREET TAXI RANK.

12.4 PINETOWN TO PAVILION SHOPPING CENTRE

FROM PINETOWN HILL STREET TAXI RANK TURN RIGHT TO ANDERSON ROAD, LEFT TO OLD MAIN ROAD, LEFT TO M13, INTO N3, OFF RAMP TO AND TURN RIGHT TO SPINE ROAD LEFT TO PAVILION SHOPPING CENTRE AND RETURN THE SAME ROUTE TO PINETOWN HILL STREET TAXI RANK. ALTERNATIVE ROUTE

PINETOWN TO PAVILION SHOPPING CENTRE



LGKZNG48-2019-MAR

**REGION: ALL** 

1) Application Number: APP0101025

Applicant: BT SHEZI ID NO. 5901280594080

Association: PINETOWN TAXI OWNERS ASSOC.( HILL

STREET)

3)

2) Gazette Number: LGKZNG48-2019-MAR

4) Applicant Address: 20 JOHN ROSE DRIVE MARIANRIDGE KWAZULU-NATAL

3610

5) Existing Licence Holder: NOT APPLICABLE

ID NO. NOT APPLICABLE

6) Existing Licence Holder Address:

NOT APPLICABLE

7) Type of application: ADD AUTHORISATIONS/ROUTES

Operating Licence Number: LGKZN1503000695

9) Vehicle Type: MINIBUS

10) 1 X 15 (SEATED) + 0 (STANDING)

11) Region: DURBAN WEST

12.1 PINETOWN TO WESTVILLE PRISON

FROM PINETOWN HILL STREET TAXI RANK RIGHT TO ANDERSON ROAD, LEFT TO OLD MAIN ROAD, RIGHT TO STAPLETON ROAD, LEFT TO M13, INTO N3, OFF RAMP TO AND TURN RIGHT TO SPINE ROAD, RIGHT TO ACCESS ROAD, TO WESTVILLE PRISON AND RETURN ON THE SAME ROUTE TO PINETOWN HILL STREET TAXI RANK.

8)

12.2 PINETOWN TO WESTMEAD INDUSTRIAL AREA.

ROUTE 4: FROM PINETOWN HILL STREET TAXI RANK RIGHT TO ANDERSON ROAD LEFT TO OLD MAIN ROAD RIGHT TO GILLITS ROAD PROCEEDING AND SETTING DOWN PASSENGERS ON THE INDUSTRIES PROCEED TO MOTALA FARM WHICH IS SITUATED ALONG FACTORIES PICK UP AND SET DOWN PASSENGERS DOWN TO ALEXANDER ROAD TO EDGEWOOD COLLEGE RETURN TO OLD MAIN ROAD RIGHT TO ANDERSON ROAD LEFT TO STANFIELD LANE TO PINETOWN HILL STREET TAXI RANK.

12.3 PINETOWN TO RK KHAN HOSPITAL

FROM PINETOWN HILL STREET TAXI RANK INTO ANDERSON ROAD TURN RIGHT OLD MAIN ROAD LEFT TO SIDE ROAD LEADING TO THE INTERSECTION OF ST JOHNS AVENUE, TURN RIGHT ON ST JOHN AVENUE JOINING M7 OFF RAMP AND TURN RIGHT OT HANS DETTMAN ROAD, LEFT TO HIGGINSON HIGHWAY, LEFT TO WESTCLIFFE OFF RAMP LEFT TO RK KHAN CIRCLE, AND TURN RIGHT TO RANK NO.109 OPPOSITE RK KHAN HOSPITAL AND RETURN ON THE SAME ROUTE TO PINETOWN HILL STREET TAXI RANK,

ALTERNATIVE ROUTE:

FROM PINETOWN HILL STREET TAXI RANK TURN RIGHT TO ANDERSON ROAD, RIGHT TO OLD MAIN ROAD, RIGHT TO STAPLETON ROAD, LEFT TO UNDERWOOD ROAD, RIGHT TO LIMPUS ROAD, INTO HANS DETTMAN ROAD, LEFT TO HIGGINSON HIGHWAY, LEFT TO WESTCLIFFE OFF RAMP, LEFT TO RK KHAN CIRCLE, RIGHT TO RANK 109 OPPOSITE RK KHAN HOSPITAL AND RETURN ON THE SAME ROUTE TO PINETOWN HILL STREET TAXI RANK.

12.4 PINETOWN TO PAVILION SHOPPING CENTRE

FROM PINETOWN HILL STREET TAXI RANK TURN RIGHT TO ANDERSON ROAD, LEFT TO OLD MAIN ROAD, LEFT TO M13, INTO N3, OFF RAMP TO AND TURN RIGHT TO SPINE ROAD LEFT TO PAVILION SHOPPING CENTRE AND RETURN THE SAME ROUTE TO PINETOWN HILL STREET TAXI RANK. ALTERNATIVE ROUTE

PINETOWN TO PAVILION SHOPPING CENTRE



LGKZNG48-2019-MAR

**REGION: ALL** 

1) Application Number: APP0101143

**Applicant:** B NDLOVU **ID NO.** 5403125406083

Association: PINETOWN TAXI OWNERS ASSOC.( HILL

STREET)

3)

5) Existing Licence Holder: NOT APPLICABLE

**ID NO. NOT APPLICABLE** 

2) Gazette Number: LGKZNG48-2019-MAR

4) Applicant Address: 6 BATH ROAD PINETOWN 3610

6) Existing Licence Holder Address:

NOT APPLICABLE

7) Type of application: ADD AUTHORISATIONS/ROUTES

Operating Licence Number: LGKZN1503000803

9) Vehicle Type: MINIBUS

**10)** 1 X 15 (SEATED) + 0 (STANDING)

11) Region: DURBAN WEST

12.1 PINETOWN TO WESTVILLE PRISON

FROM PINETOWN HILL STREET TAXI RANK RIGHT TO ANDERSON ROAD, LEFT TO OLD MAIN ROAD, RIGHT TO STAPLETON ROAD, LEFT TO M13, INTO N3, OFF RAMP TO AND TURN RIGHT TO SPINE ROAD, RIGHT TO ACCESS ROAD, TO WESTVILLE PRISON AND RETURN ON THE SAME ROUTE TO PINETOWN HILL STREET TAXI RANK.

8)

12.2 PINETOWN TO WESTMEAD INDUSTRIAL AREA.

ROUTE 4: FROM PINETOWN HILL STREET TAXI RANK RIGHT TO ANDERSON ROAD LEFT TO OLD MAIN ROAD RIGHT TO GILLITS ROAD PROCEEDING AND SETTING DOWN PASSENGERS ON THE INDUSTRIES PROCEED TO MOTALA FARM WHICH IS SITUATED ALONG FACTORIES PICK UP AND SET DOWN PASSENGERS DOWN TO ALEXANDER ROAD TO EDGEWOOD COLLEGE RETURN TO OLD MAIN ROAD RIGHT TO ANDERSON ROAD LEFT TO STANFIELD LANE TO PINETOWN HILL STREET TAXI RANK.

12.3 PINETOWN TO RK KHAN HOSPITAL

FROM PINETOWN HILL STREET TAXI RANK INTO ANDERSON ROAD TURN RIGHT OLD MAIN ROAD LEFT TO SIDE ROAD LEADING TO THE INTERSECTION OF ST JOHNS AVENUE, TURN RIGHT ON ST JOHN AVENUE JOINING M7 OFF RAMP AND TURN RIGHT OT HANS DETTMAN ROAD, LEFT TO HIGGINSON HIGHWAY, LEFT TO WESTCLIFFE OFF RAMP LEFT TO RK KHAN CIRCLE, AND TURN RIGHT TO RANK NO.109 OPPOSITE RK KHAN HOSPITAL AND RETURN ON THE SAME ROUTE TO PINETOWN HILL STREET TAXI RANK

ALTERNATIVE ROUTE:

FROM PINETOWN HILL STREET TAXI RANK TURN RIGHT TO ANDERSON ROAD, RIGHT TO OLD MAIN ROAD, RIGHT TO STAPLETON ROAD, LEFT TO UNDERWOOD ROAD, RIGHT TO LIMPUS ROAD, INTO HANS DETTMAN ROAD, LEFT TO HIGGINSON HIGHWAY, LEFT TO WESTCLIFFE OFF RAMP, LEFT TO RK KHAN CIRCLE, RIGHT TO RANK 109 OPPOSITE RK KHAN HOSPITAL AND RETURN ON THE SAME ROUTE TO PINETOWN HILL STREET TAXI RANK.

12.4 PINETOWN TO PAVILION SHOPPING CENTRE

FROM PINETOWN HILL STREET TAXI RANK TURN RIGHT TO ANDERSON ROAD, LEFT TO OLD MAIN ROAD, LEFT TO M13, INTO N3, OFF RAMP TO AND TURN RIGHT TO SPINE ROAD LEFT TO PAVILION SHOPPING CENTRE AND RETURN THE SAME ROUTE TO PINETOWN HILL STREET TAXI RANK. ALTERNATIVE ROUTE

PINETOWN TO PAVILION SHOPPING CENTRE



LGKZNG48-2019-MAR

**REGION: ALL** 

1) **Application Number: APP0101147** 

**Applicant: BHEKIZIZWE NDLOVU ID NO.** 5403125406083

Association: PINETOWN TAXI OWNERS ASSOC.( HILL STRFFT)

3)

Existing Licence Holder: NOT APPLICABLE

**ID NO. NOT APPLICABLE** 

- 2) Gazette Number: LGKZNG48-2019-MAR
- 4) Applicant Address: 6 BATH ROAD **PINETOWN** 3610
- 6) **Existing Licence Holder Address:**

NOT APPLICABLE

Type of application: ADD AUTHORISATIONS/ROUTES

**Operating Licence Number:** LGKZN1503001670

9) Vehicle Type: MINIBUS

10) 1 X 15 (SEATED) + 0 (STANDING)

11) Region: DURBAN WEST

12.1 PINETOWN TO WESTVILLE PRISON

> FROM PINETOWN HILL STREET TAXI RANK RIGHT TO ANDERSON ROAD, LEFT TO OLD MAIN ROAD, RIGHT TO STAPLETON ROAD, LEFT TO M13, INTO N3, OFF RAMP TO AND TURN RIGHT TO SPINE ROAD, RIGHT TO ACCESS ROAD, TO WESTVILLE PRISON AND RETURN ON THE SAME ROUTE TO PINETOWN HILL STREET TAXI RANK.

8)

12.2 PINETOWN TO WESTMEAD INDUSTRIAL AREA.

> ROUTE 4: FROM PINETOWN HILL STREET TAXI RANK RIGHT TO ANDERSON ROAD LEFT TO OLD MAIN ROAD RIGHT TO GILLITS ROAD PROCEEDING AND SETTING DOWN PASSENGERS ON THE INDUSTRIES PROCEED TO MOTALA FARM WHICH IS SITUATED ALONG FACTORIES PICK UP AND SET DOWN PASSENGERS DOWN TO ALEXANDER ROAD TO EDGEWOOD COLLEGE RETURN TO OLD MAIN ROAD. RIGHT TO ANDERSON ROAD LEFT TO STANFIELD LANE TO PINETOWN HILL STREET TAXI RANK.

12.3 PINETOWN TO RK KHAN HOSPITAL

> FROM PINETOWN HILL STREET TAXI RANK INTO ANDERSON ROAD TURN RIGHT OLD MAIN ROAD LEFT TO SIDE ROAD LEADING TO THE INTERSECTION OF ST JOHNS AVENUE, TURN RIGHT ON ST JOHN AVENUE JOINING M7 OFF RAMP AND TURN RIGHT OT HANS DETTMAN ROAD, LEFT TO HIGGINSON HIGHWAY, LEFT TO WESTCLIFFE OFF RAMP LEFT TO RK KHAN CIRCLE, AND TURN RIGHT TO RANK NO.109 OPPOSITE RK KHAN HOSPITAL AND RETURN ON THE SAME ROUTE TO PINETOWN HILL STREET TAXI RANK

ALTERNATIVE ROUTE:

FROM PINETOWN HILL STREET TAXI RANK TURN RIGHT TO ANDERSON ROAD, RIGHT TO OLD MAIN ROAD, RIGHT TO STAPLETON ROAD, LEFT TO UNDERWOOD ROAD, RIGHT TO LIMPUS ROAD, INTO HANS DETTMAN ROAD, LEFT TO HIGGINSON HIGHWAY, LEFT TO WESTCLIFFE OFF RAMP, LEFT TO RK KHAN CIRCLE, RIGHT TO RANK 109 OPPOSITE RK KHAN HOSPITAL AND RETURN ON THE SAME ROUTE TO PINETOWN HILL STREET TAXI RANK.

12.4 PINETOWN TO PAVILION SHOPPING CENTRE

FROM PINETOWN HILL STREET TAXI RANK TURN RIGHT TO ANDERSON ROAD, LEFT TO OLD MAIN ROAD, LEFT TO M13, INTO N3, OFF RAMP TO AND TURN RIGHT TO SPINE ROAD LEFT TO PAVILION SHOPPING CENTRE AND RETURN THE SAME ROUTE TO PINETOWN HILL STREET TAXI RANK. ALTERNATIVE ROUTE

PINETOWN TO PAVILION SHOPPING CENTRE



LGKZNG48-2019-MAR

**REGION: ALL** 

1) **Application Number: APP0101150** 

> Applicant: CL PIENAAR ID NO. 6007075217082

Association: PINETOWN TAXI OWNERS ASSOC.( HILL

STREET)

3)

5) Existing Licence Holder: NOT APPLICABLE

**ID NO. NOT APPLICABLE** 

2) Gazette Number: LGKZNG48-2019-MAR

4) **Applicant Address:** P O BOX 11313 **ASHWOOD** KWAZULU NATAL

3605

6) **Existing Licence Holder Address:** 

NOT APPLICABLE

Type of application: ADD AUTHORISATIONS/ROUTES 7)

9) Vehicle Type: MINIBUS 8) **Operating Licence Number:** LGKZN1503000422

10) 1 X 13 (SEATED) + 0 (STANDING)

11) Region: DURBAN WEST

12.1 PINETOWN TO RK KHAN HOSPITAL

> FROM PINETOWN HILL STREET TAXI RANK INTO ANDERSON ROAD TURN RIGHT OLD MAIN ROAD LEFT TO SIDE ROAD LEADING TO THE INTERSECTION OF ST JOHNS AVENUE, TURN RIGHT ON ST JOHN AVENUE JOINING M7 OFF RAMP AND TURN RIGHT OT HANS DETTMAN ROAD, LEFT TO HIGGINSON HIGHWAY, LEFT TO WESTCLIFFE OFF RAMP LEFT TO RK KHAN CIRCLE, AND TURN RIGHT TO RANK NO.109 OPPOSITE RK KHAN HOSPITAL AND RETURN ON THE SAME ROUTE TO PINETOWN HILL STREET TAXI RANK

ALTERNATIVE ROUTE:

FROM PINETOWN HILL STREET TAXI RANK TURN RIGHT TO ANDERSON ROAD. RIGHT TO OLD MAIN ROAD, RIGHT TO STAPLETON ROAD, LEFT TO UNDERWOOD ROAD, RIGHT TO LIMPUS ROAD, INTO HANS DETTMAN ROAD, LEFT TO HIGGINSON HIGHWAY, LEFT TO WESTCLIFFE OFF RAMP, LEFT TO RK KHAN CIRCLE, RIGHT TO RANK 109 OPPOSITE RK KHAN HOSPITAL AND RETURN ON THE SAME ROUTE TO PINETOWN HILL STREET TAXI RANK.

12.2 PINETOWN TO PAVILION SHOPPING CENTRE

FROM PINETOWN HILL STREET TAXI RANK TURN RIGHT TO ANDERSON ROAD, LEFT TO OLD MAIN ROAD, LEFT TO M13, INTO N3, OFF RAMP TO AND TURN RIGHT TO SPINE ROAD LEFT TO PAVILION SHOPPING CENTRE AND RETURN THE SAME ROUTE TO PINETOWN HILL STREET TAXI RANK. ALTERNATIVE ROUTE

PINETOWN TO PAVILION SHOPPING CENTRE

FROM PINETOWN HILL STREET TAXI RANK RIGHT TO ANDERSON ROAD, LEFT TO OLD MAIN ROAD, RIGHT TO STAPLETON ROAD, LEFT TO M13, INTO N3, OFF RAMP TO AND TURN RIGHT TO SPINE ROAD LEFT TO PAVILION SHOPPING CENTRE AND RETURN THE SAME ROUTE TO PINETOWN HILL STREET TAXI RANK.

12.3 PINETOWN TO WESTMEAD INDUSTRIAL AREA.

> ROUTE 4: FROM PINETOWN HILL STREET TAXI RANK RIGHT TO ANDERSON ROAD LEFT TO OLD MAIN ROAD RIGHT TO GILLITS ROAD PROCEEDING AND SETTING DOWN PASSENGERS ON THE INDUSTRIES PROCEED TO MOTALA FARM WHICH IS SITUATED ALONG FACTORIES PICK UP AND SET DOWN PASSENGERS DOWN TO ALEXANDER ROAD TO EDGEWOOD COLLEGE RETURN TO OLD MAIN ROAD RIGHT TO ANDERSON ROAD LEFT TO STANFIELD LANE TO PINETOWN HILL STREET TAXI RANK.

12.4 PINETOWN TO WESTVILLE PRISON

> FROM PINETOWN HILL STREET TAXI RANK RIGHT TO ANDERSON ROAD, LEFT TO OLD MAIN ROAD, RIGHT TO STAPLETON ROAD, LEFT TO M13, INTO N3, OFF RAMP TO AND TURN RIGHT TO SPINE ROAD, RIGHT TO ACCESS ROAD, TO WESTVILLE PRISON AND RETURN ON THE SAME ROUTE TO PINETOWN HILL STREET TAXI RANK.



LGKZNG48-2019-MAR

**REGION: ALL** 

1) Application Number: APP0101243

Applicant: CL PIENAAR ID NO. 6007075217082

Association: PINETOWN TAXI OWNERS ASSOC.( HILL

STREET)

3)

5) Existing Licence Holder: NOT APPLICABLE

**ID NO. NOT APPLICABLE** 

2) Gazette Number: LGKZNG48-2019-MAR

4) Applicant Address: P O BOX 11313 ASHWOOD

KWAZULU NATAL 3605

6) Existing Licence Holder Address:

**Operating Licence Number:** 

NOT APPLICABLE

LGKZN1503001593

7) Type of application: ADD AUTHORISATIONS/ROUTES

, ,,

) Vehicle Type: MINIBUS 10) 1 X 15 (SEATED) + 0 (STANDING)

11) Region: DURBAN WEST

12.1 PINETOWN TO WESTVILLE PRISON

FROM PINETOWN HILL STREET TAXI RANK RIGHT TO ANDERSON ROAD, LEFT TO OLD MAIN ROAD, RIGHT TO STAPLETON ROAD, LEFT TO M13, INTO N3, OFF RAMP TO AND TURN RIGHT TO SPINE ROAD, RIGHT TO ACCESS ROAD, TO WESTVILLE PRISON AND RETURN ON THE SAME ROUTE TO PINETOWN HILL STREET TAXI RANK.

8)

12.2 PINETOWN TO WESTMEAD INDUSTRIAL AREA.

ROUTE 4: FROM PINETOWN HILL STREET TAXI RANK RIGHT TO ANDERSON ROAD LEFT TO OLD MAIN ROAD RIGHT TO GILLITS ROAD PROCEEDING AND SETTING DOWN PASSENGERS ON THE INDUSTRIES PROCEED TO MOTALA FARM WHICH IS SITUATED ALONG FACTORIES PICK UP AND SET DOWN PASSENGERS DOWN TO ALEXANDER ROAD TO EDGEWOOD COLLEGE RETURN TO OLD MAIN ROAD RIGHT TO ANDERSON ROAD LEFT TO STANFIELD LANE TO PINETOWN HILL STREET TAXI RANK.

12.3 PINETOWN TO RK KHAN HOSPITAL

FROM PINETOWN HILL STREET TAXI RANK INTO ANDERSON ROAD TURN RIGHT OLD MAIN ROAD LEFT TO SIDE ROAD LEADING TO THE INTERSECTION OF ST JOHNS AVENUE, TURN RIGHT ON ST JOHN AVENUE JOINING M7 OFF RAMP AND TURN RIGHT OT HANS DETTMAN ROAD, LEFT TO HIGGINSON HIGHWAY, LEFT TO WESTCLIFFE OFF RAMP LEFT TO RK KHAN CIRCLE, AND TURN RIGHT TO RANK NO.109 OPPOSITE RK KHAN HOSPITAL AND RETURN ON THE SAME ROUTE TO PINETOWN HILL STREET TAXI RANK.

ALTERNATIVE ROUTE:

FROM PINETOWN HILL STREET TAXI RANK TURN RIGHT TO ANDERSON ROAD, RIGHT TO OLD MAIN ROAD, RIGHT TO STAPLETON ROAD, LEFT TO UNDERWOOD ROAD, RIGHT TO LIMPUS ROAD, INTO HANS DETTMAN ROAD, LEFT TO HIGGINSON HIGHWAY, LEFT TO WESTCLIFFE OFF RAMP, LEFT TO RK KHAN CIRCLE, RIGHT TO RANK 109 OPPOSITE RK KHAN HOSPITAL AND RETURN ON THE SAME ROUTE TO PINETOWN HILL STREET TAXI RANK.

12.4 PINETOWN TO PAVILION SHOPPING CENTRE

FROM PINETOWN HILL STREET TAXI RANK TURN RIGHT TO ANDERSON ROAD, LEFT TO OLD MAIN ROAD, LEFT TO M13, INTO N3, OFF RAMP TO AND TURN RIGHT TO SPINE ROAD LEFT TO PAVILION SHOPPING CENTRE AND RETURN THE SAME ROUTE TO PINETOWN HILL STREET TAXI RANK. ALTERNATIVE ROUTE

PINETOWN TO PAVILION SHOPPING CENTRE



LGKZNG48-2019-MAR

**REGION: ALL** 

1) Application Number: APP0102212

3) Applicant: CM MSHENGU ID NO. 5112240602084

**Association:** GRANGE AND WESTGATE TAXI

ASSOCIATION

5) Existing Licence Holder: NOT APPLICABLE

**ID NO. NOT APPLICABLE** 

2) Gazette Number: LGKZNG48-2019-MAR

4) Applicant Address:
22 SOMERSET ROAD
RICHMOND CRESCENT, PMBURG, KWA-ZULU
NATAL
3201

6) Existing Licence Holder Address:

NOT APPLICABLE

7) Type of application: ADD AUTHORISATIONS/ROUTES

9) Vehicle Type: MINIBUS

8) Operating Licence Number:

LGKZN0403000329

**10)** 1 X 15 (SEATED) + 0 (STANDING)

11) Region: UMGUNGUNDLOVU

12.1 GRANGE TAXI RANK TO MKHONDENI AND RETURN.

**ROUTE 1: GRANGE TO MKHONDENI** 

FROM GRANGE TAXI RANK IN WHITE ROAD, TURN RIGHT INTO TURNBULL, RIGHT INTO BAKEWELL, LEFT INTO SKHUMBUZO NGWENYA ROAD, TURN LEFT INTO UNNAMED ROAD, RIGHT INTO CORBETT, JORDAAN ROAD, UNNAMED ROAD, TOWNING ROAD, RIGHT INTO WHITE ROAD, LEFT INTO REGGIE HADEBE, TRAVEL FOR 6 KMS TURN RIGHT INTO UNNAMED ROAD INTO SHENSTONE FARM, BACK TO REGGIE HADEBE ROAD, TURN RIGHT INTO GLADYS MANZI ROAD, RIGHT INTO OLD FIELD ROAD, LEFT INTO HAWORTH ROAD, RIGHT INTO YARBOROUGH ROAD, LEFT INTO SHORTS RETREAT ROAD, LEFT INTO HALSTED ROAD, LEFT INTO CB DOWNES ROAD, LEFT INTO GLADYS MANZI ROAD, ARCHIE GUMEDE DRIVE, RIGHT INTO SKHUMBUZO NGWENYA ROAD, RIGHT INTO BAKEWELL, TURNBULL INTO GRANGE & WESTGATE TAXI RANK IN WHITE ROAD. PICKING AND DROPPING PASSENGERS ON DESIGNATED SPOTS ALONG THE ROUTE TO AND FROM MKHONDENI.



LGKZNG48-2019-MAR

**REGION: ALL** 

1) Application Number: APP0102274

3) Applicant: BJ CHAMANE ID NO. 6611225290087

Association: GRANGE AND WESTGATE TAXI

**ASSOCIATION** 

2) Gazette Number: LGKZNG48-2019-MAR4) Applicant Address:

**Applicant Address:** 38 VISAGIE RD GRANGE

PIETERMARITZBURG KWAZULU-NATAL

3201

5) Existing Licence Holder: NOT APPLICABLE

**ID NO.** NOT APPLICABLE

6) Existing Licence Holder Address:

NOT APPLICABLE

7) Type of application: ADD AUTHORISATIONS/ROUTES

8) Operating Licence Number:

LGKZN0403001559

9) Vehicle Type: MINIBUS 10) 1 X 15 (SEATED) + 0 (STANDING)

11) Region: UMGUNGUNDLOVU

12.1 GRANGE TAXI RANK TO MKHONDENI AND RETURN.

ROUTE 1: GRANGE TO MKHONDENI

FROM GRANGE TAXI RANK IN WHITE ROAD, TURN RIGHT INTO TURNBULL, RIGHT INTO BAKEWELL, LEFT INTO SKHUMBUZO NGWENYA ROAD, TURN LEFT INTO UNNAMED ROAD, RIGHT INTO CORBETT, JORDAAN ROAD, UNNAMED ROAD, TOWNING ROAD, RIGHT INTO WHITE ROAD, LEFT INTO REGGIE HADEBE, TRAVEL FOR 6 KMS TURN RIGHT INTO UNNAMED ROAD INTO SHENSTONE FARM, BACK TO REGGIE HADEBE ROAD, TURN RIGHT INTO GLADYS MANZI ROAD, RIGHT INTO OLD FIELD ROAD, LEFT INTO HAWORTH ROAD, RIGHT INTO YARBOROUGH ROAD, LEFT INTO SHORTS RETREAT ROAD, LEFT INTO HALSTED ROAD, LEFT INTO CB DOWNES ROAD, LEFT INTO GLADYS MANZI ROAD, ARCHIE GUMEDE DRIVE, RIGHT INTO SKHUMBUZO NGWENYA ROAD, RIGHT INTO BAKEWELL, TURNBULL INTO GRANGE & WESTGATE TAXI RANK IN WHITE ROAD. PICKING AND DROPPING PASSENGERS ON DESIGNATED SPOTS ALONG THE ROUTE TO AND FROM MKHONDENI.



LGKZNG48-2019-MAR

**REGION: ALL** 

1) Application Number: APP0102282

3) Applicant: P L MTHEMBU ID NO. 8409105538081

**Association:** KWAMNYANDU TAXI OWNERS

ASSOCIATION

5) Existing Licence Holder: FP MTHEMBU

ID NO. 3906300320087

2) Gazette Number: LGKZNG48-2019-MAR

4) Applicant Address: BB 297 UMLAZI UMLAZI T/SHIP KWAZULU NATAL 4066

6) Existing Licence Holder Address:

U 1512 UMLAZI TOWNSHIP P.O. UMLAZI DURBAN KWA-ZULU NATAL

4066

Type of application: DECEASED TRANSFER AND NEW 8) Operating Licence Number: LKNKZN0115690 OPERATING LICENCE

OI LIVIIIIO LIOLINOL

9) Vehicle Type: MINIBUS TAXI 10) 1 X 9-16 (SEATED) + 0 (STANDING)

11) Region: NINGIZMU 2

12.1 UMLAZI SECTION Z TO DURBAN METRO

FROM Z RANK, JOIN SPINAL ROAD, TURN RIGHT INTO SIMELNANE ROAD, TURN RIGHT INTO DINIZULU GROVE, TURN RIGHT INTO BHUBESI PLACE AA, TURN RIGHT INTO NGWENYA GROVE, TURN RIGHT INTO BOYI SIMELANE AVENUE, LEFT INTO MUGABE ROAD, LEFT INTO SOUTH SPINAL ROAD AND PROCEED AS PER ROUTE 5.

12.2 UMLAZI SECTION Z TO DURBAN METRO

FROM Z RANK, JOIN SOUTH SPINAL ROAD, TURN RIGHT INTO CHICAGO CRESCENT AA AND RETURN RIGHT INTO SOUTH SPINAL ROAD TO CC SECTION, SOUTH SPINAL ROAD, TURN INTO BHAMBATHA STREET, TURN INTO SHAKA CIRCLE (BB). TURN RIGHT INTO BHAMBATHA STREET, TURN LEFT INTO JEQE LN, TURN RIGHT INTO MAFUKUZELA STREET, TURN LEFT INTO MSQHOBOZA CRESCENT, TURN LEFT INTO MNYANDU ROAD, TURN RIGHT INTO NANDI ROAD, LEFT INTO MAFUKUZELA STREET, RIGHT INTO JEQE LN, LEFT INTO SOUTH SPINAL ROAD AND PROCEED AND PROCEED AS PER ROUTE 5.

12.3 UMLAZI SECTION Z TO DURBAN METRO

FROM Z RANK JOIN ROAD 2403 TO PHASE 4.5.6.7.8, LEFT INTO ROAD 2456 INTO ROAD 2474 AND RETURN ALONG ROAD 2456, RIGHT INTO ROAD 2403, RIGHT INTO 107159, RIGHT INTO SOUTH SPINAL ROAD, TURN INTO (MR60), UMBUMBULU ROAD TO Y SECTION PHILANI AREA AND RETURN, TURN LEFT INTO MR60, RIGHT INTO ROAD 2103 U SECTION, TURN LEFT INTO ROAD 2108, RIGHT INTO MAYIBUYE DRIVE, TURN LEFT INTO GUM TREE CRESCENT, JOIN MAYIBUYE DRIVE AND PROCEED AS PER ROUTE 5.

12.4 UMLAZI SECTION Z TO DURBAN METRO

FROM Z RANK JOIN MKHIWANE STREET, LEFT INTO MAYIBUYE DRIVE, TURN RIGHT INTO ROAD 1603, TURN RIGHT INTO UMDLEBE ROAD, RIGHT INTO BANANA ROAD, LEFT JOIN UMDLEBE ROAD, RIGHT INTO ROAD 1603 INTO ROAD 1703, 1702, UNIT 17, TURN RIGHT, JOIN MANGOSUTHU HIGHWAY AND PROCEED AS PER ROUTE 5.



LGKZNG48-2019-MAR

**REGION: ALL** 

#### 12.5 UMLAZI SECTION Z TO DURBAN METRO

- 5.1. FROM Z RANK, JOIN SOUTH SPINAL ROAD, LEFT INTO ROAD 2631 INTO KING SENZANGAKHONA CLOSE AND RETURN RIGHT INTO SOUTH SPINAL ROAD, TURN RIGHT INTO ROAD 2403, INTO MAYIBUYE STREET, TURN LEFT INTO PHAMBILI ROAD, P SECTION, TURN RIGHT INTO MAYIBUYE DRIVE, TURN LEFT INTO ROAD 421 AND JOIN MANGOSUTHU HIGHWAY, V ROBOT, PASS EZIMBUZINI, PASS MSHIYENI HOSPITAL, PASS REUNION, JOIN M30, JOIN M4 FREEWAY TO DURBAN INTO WEST STREET TO POINT ROAD, TURN LEFT INTO FIELD STREET, TURN LEFT INTO PINE STREET, ALONG KINGSGATE TO MARKET, TO RANK 101/50 AND RETURN ALONG THE SAME ROUTE IN REVERSE.
- 5.2. FROM Z RANK JOIN MKHIWANE STREET, LEFT INTOMAYIBUYE DRIVE, TURN RIGHT INTO ROAD 1603, INTOEPHRAIM MDALA INTO MAPHUMULO ROAD, RIGHT INTOMANGOSUTHU HIGHWAY TO SOUTH COAST ROAD PASS WEMA, MOBENI, CLAIRWOOD, LEFT INTO EDWIN SWALES VCDRIVE RIGHT INTO SARNIA ROAD, INTO UMBILO ROAD, RIGHTINTO BEREA ROAD, LEFT INTO WARWICK AVENUE, RIGHT INTO ALICE STREET, RIGHT INTO MARKET ROAD AND PROCEED TO MARKET RANK 101/50, AND RETURN.
- 5.3. FROM MANGOSUTHU HIGHWAY, RIGHT INTO ROAD NO.12 AND PROCEED TURNING LEFT INTO EZIMBUZINI TAXI RANK OR PROCEED JOINING OLD SOUTH COAST ROAD, RIGHT INTO SOUTH COAST ROAD, PROCEED TO JOIN M4 INKOSI ALBERTLUTHULI FREEWAY AND PROCEED TO RANK 101/50.
- 5.4. FROM MANGOSUTHU HIGHWAY TURN LEFT INTO OFF RAMP "TO MSHIYENI HOSPITAL AND TURNING LEFT INTO AN ONRAMP TO MANGOSUTHU HIGHWAY INTO SOUTH COAST ROAD AND PROCEED TO THE M4 (INKOSI ALBERT LUTHULI FREEWAY). LEFT INTO MOORE ROAD OFF RAMP INTO WARWICK AVENUE, RIGHT INTO ALICE STREET, RIGHT INTO MARKET ROAD AND PROCEED TO RANK 101/50 ON MARKET ROAD.

#### ALTERNATIVE

- 5.5. FROM M4 RIGHT INTO WEST STREET INTO POINT ROAD, RIGHT "INTO BAY TERRACE, RIGHT INTO STANGER STREET, LEFT INTO ORDNANCE ROAD, INTO LEOPARD STREET, INTO WARWICK AVENUE, RIGHT INTO ALICE STREET, RIGHT INTO MARKET ROAD AND PROCEED TO RANK 101/50 ON MARKET ROAD AND RETURN SUBSTANTIALLY ALONG THE SAME ROUTE IN REVERSE.
- 5.6. FROM M4 LEFT INTO MOORE ROAD OFF RAMP INTO WARWICK "AVENUE, RIGHT INTO ALICE STREET, RIGHT INTO GREYSTREET, RIGHT INTO QUEEN STREET AND PROCEED TO RANK ON QUEEN OUTSIDE THE CATHEDRAL, RANK 101 AND RETURN SUBSTANTIALLY ALONG THE SAME ROUTE IN REVERSE.



LGKZNG48-2019-MAR

**REGION: ALL** 

1) Application Number: APP0102362

3) Applicant: PV MASENGEMU ID NO. 6908190372084

**Association: KLIPRIVER TAXI ASSOCIATION** 

5) Existing Licence Holder: NOT APPLICABLE

**ID NO. NOT APPLICABLE** 

2) Gazette Number: LGKZNG48-2019-MAR

4) Applicant Address: P.O BOX 5211 EZAKHENI

3381

6) Existing Licence Holder Address:

NOT APPLICABLE

7) Type of application: NEW OPERATING LICENCE 8) Operating Licence Number: NOTAVAILABLE

9) Vehicle Type: MINIBUS 10) 1 X 15 (SEATED) + 0 (STANDING)

11) Region: UTHUKELA

#### **12.1** EZAKHENI TO LADYSMITH/EMNAMBITHI

#### INBOUND.

FROM APPROVED TAXI RANK AT SECTION E SUPERMARKET, CHIEF LUTHULI STREET TURN RIGHT INTO MOSES MABIDA STREET, TURN LEFT INTO P333 ROAD, TURN RIGHT INTO PIETERS ROAD, TURN LEFT TO HELPMEKAAR ROAD, DANSKRAAL LOAD AND OFFLOAD, PROCEED TO HELPMEKAAR ROAD, TURN LEFT INTO NEWCASTLE ROAD AND TURN LEFT INTO THOMPSON ROAD, ILLING ROAD LOAD AND OFF LOAD, TURN RIGHT INTO ALFRED STREET, TURN LEFT INTO CRAWSHAW ROAD INTO LYELL STREET TURN LEFT INTO LYELL STREET TURN LEFT INTO LYELL STREET TURN LEFT INTO MURCHISON STREET OFF LOAD ALONG MURCHISON AND TURN LEFT INTO KING STEED AND LEFT INTO LYELL STREET AND TURN RIGHT INTO LYELL STREET TAXI RANK.

#### OUTBOUND.

FROM ILLING ROAD TAXI RANK, TURN RIGHT INTO ALFRED STREET, TURN RIGHT INTO NEWCASTLE ROAD N11, TURN LEFT INTO DRIEFONTEIN ROAD, TURN LEFT INTO D287 ROAD ALONG D287 OFFLOAD AND LOAD, TURN LEFT OR RIGHT INTO ESIDAKENI BURFORD TAXI RANK.

NB: LOAD AND OFFLOAD AT APPROVED AREAS ONLY.



LGKZNG48-2019-MAR

**REGION: ALL** 

1) **Application Number: APP0102985** 

3) Applicant: MP DUBE **ID NO.** 5101145508082

Association: ST WENDOLINS KLAARWATER TAXI

OWNERS ASS.

Existing Licence Holder: NOT APPLICABLE

**ID NO.** NOT APPLICABLE

2) Gazette Number: LGKZNG48-2019-MAR

4) **Applicant Address:** NO. 7 NGCOBO STREET **PINETOWN** 3609

6) **Existing Licence Holder Address:** 

**Operating Licence Number:** 

NOT APPLICABLE

LGKZN1503000315

Type of application: ADD AUTHORISATIONS/ROUTES

Vehicle Type: MINIBUS

10) 1 X 12 (SEATED) + 0 (STANDING)

11) Region: DURBAN WEST

12.1 ST WENDOLINS TO RK KHAN HOSPITAL

FROM ST WENDOLINS TAXI RANK TURN LEFT TO M1, PICK UP PASSENGERS, LEFT TO HANS DETMAN HIGHWAY (M34), PICK UP PASSENGERS, RIGHT TO KLAARWATER ROAD (NO PICK UP OF PASSENGERS), AND RIGHT TO SHALLCROSS ROAD, LEFT TO RK KHAN CIRCLE, SET DOWN PASSSENGERS ONLY AND THEN TURN RIGHT TO RANK NO 109 OPPOSITE RK KHAN HOSPITAL AND RETURN ON THE SAME ROUTE TO ST WENDOLINS TAXI RANK

8)

ALTERNATIVE ROUTE

FROM ST WENDOLINS TAXI RANK, LEFT TO M1, PICK UP PASSENGERS, LEFT TO RK KHAN CIRCLE, ONLY SETTING DOWN OF PASSENGERS, RIGHT TO RANK 109 NEXT TO RK KHAN HOSPITAL AND RETURN ON THE SAME ROUTE TO ST. WENDOLINS TAXI RANK.



LGKZNG48-2019-MAR

**REGION: ALL** 

1) **Application Number: APP0104125** 

3) Applicant: T GUMBI ID NO. 8704295393085

**Association: ZWARTKOP TAXI ASSOCIATION** 

2) Gazette Number: LGKZNG48-2019-MAR

4) **Applicant Address:** 37 GILBERE ROAD BISLEY **PIETERMARITZBURG** 

**KWA-ZULU NATAL** 

5) Existing Licence Holder: MJ GUMBI

ID NO. 4301295180085

6) **Existing Licence Holder Address:** 

P.O.BOX 8458 **CUMBERWOOD KZN KWA-ZULU NATAL** 

3235

Type of application: DECEASED TRANSFER 7)

LGKZN0403002350

8)

10) 1 X 15 (SEATED) + 0 (STANDING)

**Operating Licence Number:** 

Vehicle Type: MINIBUS 11) Region: UMGUNGUNDLOVU

9)

#### 12.1 ZWARTKOP TAXI ASSOCIATION.

1.1 FROM GUBESHE TO RETIEF STREET TERMINAL.

INBOUND: FROM GUBESHE TERMINUS INTO AND ALONG P399 INTO ZM109, INTO MR139, INTO SWEETWATERS ROAD, INTO SWARTKOP ROAD, INTO MAYORS WALK (M80), INTO AND ALONG BERG STREET TO THE RANK AT THE CORNER OF RETIEF AND BERG STREET.

1.2 FROM RETIEF STREET TERMINAL TO GUBESHE

OUTBOUND: FROM RETIEF STREET TERMINAL INTO BERG STREET, LEFT INTO EAST STREET, LEFT INTO BOOM STREET, RIGHT INTO RETIEF STREET, LEFT INTO VICTORIA ROAD WHICH BECOMES WINSTON ROAD AND RIGHT INTO MAYORS WALK WHICH BECOMES SWARTKOP ROAD AND INTO SWEETWATERS ROAD (M80), INTO M139, INTO ZM109, INTO P399 AND PROCEED TO GUBESHE TERMINUS.

#### 12.2 HILTON COLLEGE TO PIETERMARITZBURG

FROM HILTON COLLEGE INTO MR139, INTO HILTON (QUARRY SHOPPING CENTRE), RETURN TO N3 INTERSECTION AND RIGHT INTO N3, INTO DUNCAN MCKENZIE, AND INTO HYSLOP ROAD, INTO COMMERCIAL ROAD AND LEFT INTO LONGMARKET STREET AND LEFT INTO FREEDOM SQUARE( NEW TAXI RANK).

FROM CITY TERMINAL (FREEDOM SQUARE), RIGHT INTO CHURCH STREET, LEFT INTO BOSHOFF STREET, INTO CHATTERTON ROAD, INTO THE N3, INTO HILTON (QUARRY SHOPPING CENTRE), RETURN TO HILTON AND PROCEED TO HILTON COLLEGE; AS PER THE FORWARD ROUTE IN REVERSE;

FROM CITY TERMINAL (FREEDOM SQUARE), RIGHT INTO CHURCH STREET, AND LEFT INTO N3, INTO HILTON ( QUARRY SHOPPING CENTRE), RETURN TO HILTON AND PROCEED TO HILTON COLLEGE AS PER THE FORWARD ROUTE IN REVERSE.

#### 12.3 ZAYEKA TO PIETERMARITZBURG

FROM ZAYEKA-BHEKIZIZWE SCHOOL (D1132), INTO AND ALONG P399 INTO ZM109, INTO MR139, INTO SWEETWATERS ROAD, INTO SWARTKOP ROAD, INTO MAYORS WALK (M80), INTO AND ALONG BERG STREET TO THE RANK AT THE CORNER OF RETIEF AND BERG STREET

FROM RETIEF STREET TERMINAL INTO BERG STREET, LEFT INTO EAST STREET, LEFT INTO BOOM STREET, RIGHT INTO RETIEF STREET, LEFT INTO VICTORIA ROAD WHICH BECOMES WINSTON ROAD AND RIGHT INTO MAYORS WALK WHICH BECOMES SWARTKOP ROAD AND INTO SWEETWATERS ROAD (M80), INTO M139, INTO ZM109, INTO P399 AND PROCEED TO ZAYEKA- BHEKIZIZWE SCHOOL (D1132).



LGKZNG48-2019-

**REGION: ALL** 

12.4 | 4.1 FROM BHOBHONOMA (D1130) TO PIETERMARITZBURGH, RETIEF STREET TERMINAL.

INBOUND: FROM BHOBHONOMA, INTO AND ALONG P399 INTO ZM109, INTO MR139, INTO SWEETWATERS ROAD, INTO SWARTKOP ROAD, INTO MAYORS WALK ( M80), INTO AND ALONG BERG STREET TO THE RANK AT THE CORNER OF RETIEF AND BERG STREET.

4.2 FROM RETIEF STREET TERMINAL TO BHOBHONOMA (D1130).

OUTBOUND: FROM RETIEF STREET TERMINAL INTO BERG STREET, LEFT INTO EAST STREET, LEFT INTO BOOM STREET, RIGHT INTO RETIEF STREET, LEFT INTO VICTORIA ROAD WHICH BECOMES WINSTON ROAD AND RIGHT INTO MAYORS WALK WHICH BECOMES SWARTKOP ROAD AND INTO SWEETWATERS ROAD (M80), INTO M139, INTO ZM109, INTO P399 AND PROCEED TO BHOBHONOMA.

12.5 5.1 FROM EZIBONIVINI TO RETIEF STREET TERMINAL.

INBOUND: FROM EZIBONIVINI, INTO AND ALONG P399 INTO ZM109, INTO MR139, INTO SWEETWATERS ROAD, INTO SWARTKOP ROAD, INTO MAYORS WALK ( M80), INTO AND ALONG BERG STREET TO THE RANK AT THE CORNER OF RETIEF AND BERG STREET.

5.2 FROM RETIEF STREET TERMINAL TO EZIBONIVINI (P142).

OUTBOUND: FROM RETIEF STREET TERMINAL INTO BERG STREET, LEFT INTO EAST STREET, LEFT INTO BOOM STREET, RIGHT INTO RETIEF STREET, LEFT INTO VICTORIA ROAD WHICH BECOMES WINSTON ROAD AND RIGHT INTO MAYORS WALK WHICH BECOMES SWARTKOP ROAD AND INTO SWEETWATERS ROAD (M80), INTO M139, INTO ZM109, INTO P399 AND PROCEED TO EZIBONIVINI.

12.6 6.1. FROM MBUTSHANA (A3683) TO HILTON HOTEL.

INBOUND: FROM MBUTSHANA, INTO P139 AND PROCED TO HILTON HOTEL DIRECT.

6.2. FROM HILTON HOTEL TO MBUTSHANA (A3683).

OUTBOUND: FROM HILTON HOTEL, INTO P 139 AND PROCEED TO MBUTSHANA DIRECT.

12.7 7.1. FROM GUBESHE TERMINUS TO SOMME STREET RANK (BELL TO HARVARD) KPH0003.

INBOUND: FROM GUBESHE TERMINUS, INTO MR139, INTO HILTON, INTO N3, INTO CAREL ORHTMANN ROAD, INTO DISTRICT ROAD, INTO WILSON ROAD, INTO ZEEDERBURGH ROAD WHICH BECOMES MAIN ROAD, INTO MORLING STREET AND PROCEED TO SOMME STREET RANK.

7.2. FROM SOMME STREET RANK TO GUBESHE.

OUTBOUND: FROM SOMME STREET RANK, INTO MAIN ROAD WHICH BECOMES ZEEDERBURGH, INTO WILSON ROAD, DISTRICT ROAD, INTO CAREL OHRTMANN ROAD, INTO P367 INTO M139 AND PROCEED TO GUBESHE TERMINUS.

**12.8** MBUTSHANA TO RETIEF STREET (PIETERMARITZBURG)

FROM MBUTSHANA, INTO AND ALONG P399 INTO ZM109, INTO MR139, INTO SWEETWATERS ROAD, INTO SWARTKOP ROAD, INTO MAYORS WALK (M80), INTO AND ALONG BERG STREET TO THE RANK AT THE CORNER OF RETIEF AND BERG STREET.

OUTBOUND

FROM RETIEF STREET TERMINAL INTO BERG STREET, LEFT INTO EAST STREET, LEFT INTO BOOM STREET, RIGHT INTO RETIEF STREET, LEFT INTO VICTORIA ROAD WHICH BECOMES WINSTON ROAD AND RIGHT INTO MAYORS WALK WHICH BECOMES SWARTKOP ROAD AND INTO SWEETWATERS ROAD (M80), INTO M139, INTO ZM109, INTO P399 AND PROCEED TO MBUTSHANA.



LGKZNG48-2019-MAR

**REGION: ALL** 

1) Application Number: APP0104294

Applicant: AT HADEBE ID NO. 6205165640086

Association: PINETOWN TAXI OWNERS ASSOC.( HILL

STREET)

3)

2) Gazette Number: LGKZNG48-2019-MAR

4) Applicant Address: 19 A TRUMAN ROAD PADFIELD PARK PINETOWN KWA-ZULU NATAL

3610

5) Existing Licence Holder: NOT APPLICABLE

**ID NO. NOT APPLICABLE** 

6) Existing Licence Holder Address:

NOT APPLICABLE

7) Type of application: ADD AUTHORISATIONS/ROUTES 8) Operating Licence Number: LKNKZN0126771

9) Vehicle Type: NOT AVAILABLE 10) 1 X 16 (SEATED) + 0 (STANDING)

11) Region: DURBAN WEST

12.1 PINETOWN TO WESTWOOD MALL VIA WESTVILLE NORTH.

FROM PINETOWN HILL STREET NO 580 RIGHT INTO ANDERSON ROAD RIGHT INTO OLD MAIN ROAD, PROCEED TO COWIES HILL JOIN M13, PICK UP AND DROP OFF ALONG THE ROUTE E.G. WESTVILLE CENTRE AND RETURN LEFT INTO UNIVERSITY ROAD / ESSEX TERRANCE INTO WESTWOOD MALL RANK AND RETURN.

12.2 PINETOWN TO UNIVERSITY OF KWAZULU NATAL VIA WESTVILLE.

FROM HILL STREET TAXI RANK, RIGHT INTO ANDERSON, RIGHT INTO OLD MAIN ROAD, PROCEED TO COWIES HILL AND JOIN M13, DROP AND PICK UP PASSENGERS AT WESTVILLE CENTRE AND PROCEED STRAIGHT TO UNIVERSITY WESTVILLE CAMPUS AND RETURN USING THE SAME ROUTE. CONDITIONS NO DROPPING OR PICKING UP OF PASSENGERS OUTSIDE WESTWOOD MALL (UNIVERSITY ROAD/ESSEX TERRACE) ON RETURN TRIP.

12.3 PINETOWN TO WESTVILLE PRISON

FROM PINETOWN HILL STREET TAXI RANK RIGHT TO ANDERSON ROAD, LEFT TO OLD MAIN ROAD, RIGHT TO STAPLETON ROAD, LEFT TO M13, INTO N3, OFF RAMP TO AND TURN RIGHT TO SPINE ROAD, RIGHT TO ACCESS ROAD, TO WESTVILLE PRISON AND RETURN ON THE SAME ROUTE TO PINETOWN HILL STREET TAXI RANK.

12.4 PINETOWN TO WESTMEAD INDUSTRIAL AREA.

ROUTE 4: FROM PINETOWN HILL STREET TAXI RANK RIGHT TO ANDERSON ROAD LEFT TO OLD MAIN ROAD RIGHT TO GILLITS ROAD PROCEEDING AND SETTING DOWN PASSENGERS ON THE INDUSTRIES PROCEED TO MOTALA FARM WHICH IS SITUATED ALONG FACTORIES PICK UP AND SET DOWN PASSENGERS DOWN TO ALEXANDER ROAD TO EDGEWOOD COLLEGE RETURN TO OLD MAIN ROAD RIGHT TO ANDERSON ROAD LEFT TO STANFIELD LANE TO PINETOWN HILL STREET TAXI RANK.

12.5 PINETOWN TO RK KHAN HOSPITAL

FROM PINETOWN HILL STREET TAXI RANK INTO ANDERSON ROAD TURN RIGHT OLD MAIN ROAD LEFT TO SIDE ROAD LEADING TO THE INTERSECTION OF ST JOHNS AVENUE, TURN RIGHT ON ST JOHN AVENUE JOINING M7 OFF RAMP AND TURN RIGHT OT HANS DETTMAN ROAD, LEFT TO HIGGINSON HIGHWAY, LEFT TO WESTCLIFFE OFF RAMP LEFT TO RK KHAN CIRCLE, AND TURN RIGHT TO RANK NO.109 OPPOSITE RK KHAN HOSPITAL AND RETURN ON THE SAME ROUTE TO PINETOWN HILL STREET TAXI RANK,

ALTERNATIVE ROUTE:

FROM PINETOWN HILL STREET TAXI RANK TURN RIGHT TO ANDERSON ROAD, RIGHT TO OLD MAIN ROAD, RIGHT TO STAPLETON ROAD, LEFT TO UNDERWOOD ROAD, RIGHT TO LIMPUS ROAD, INTO HANS DETTMAN ROAD, LEFT TO HIGGINSON HIGHWAY, LEFT TO WESTCLIFFE OFF RAMP, LEFT TO RK KHAN CIRCLE, RIGHT TO RANK 109 OPPOSITE RK KHAN HOSPITAL AND RETURN ON THE SAME ROUTE TO PINETOWN HILL STREET TAXI RANK.



LGKZNG48-2019-MAR

**REGION: ALL** 

12.6 PINETOWN TO PAVILION SHOPPING CENTRE

FROM PINETOWN HILL STREET TAXI RANK TURN RIGHT TO ANDERSON ROAD, LEFT TO OLD MAIN ROAD, LEFT TO M13, INTO N3, OFF RAMP TO AND TURN RIGHT TO SPINE ROAD LEFT TO PAVILION SHOPPING CENTRE AND RETURN THE SAME ROUTE TO PINETOWN HILL STREET TAXI RANK. ALTERNATIVE ROUTE

PINETOWN TO PAVILION SHOPPING CENTRE

FROM PINETOWN HILL STREET TAXI RANK RIGHT TO ANDERSON ROAD, LEFT TO OLD MAIN ROAD, RIGHT TO STAPLETON ROAD, LEFT TO M13, INTO N3, OFF RAMP TO AND TURN RIGHT TO SPINE ROAD LEFT TO PAVILION SHOPPING CENTRE AND RETURN THE SAME ROUTE TO PINETOWN HILL STREET TAXI RANK.



LGKZNG48-2019-MAR

**REGION: ALL** 

I) Application Number: APP0104292

3) Applicant: SJ NDLOVU ID NO. 8509056792080

**Association: NOT AVAILABLE** 

5) Existing Licence Holder: NOT APPLICABLE

**ID NO. NOT APPLICABLE** 

2) Gazette Number: LGKZNG48-2019-MAR

4) Applicant Address: PO BOX

IXOPO 3276

6) Existing Licence Holder Address:

**Operating Licence Number: NOTAVAILABLE** 

NOT APPLICABLE

7) Type of application: NEW OPERATING LICENCE

9) Vehicle Type: OTHER 10) 1 X 0 (SEATED)

11) Region: UMGUNGUNDLOVU

**12.1** | SCHOLARS AND THEIR PERSONAL EFFECTS:

GLENMAIZE FARM TO GLENMAIZE PRIMARY SCHOOL

1ST LOAD

THIS VEHICLE STARTS FROM GLENMAIZE FARM THEN TURN LEFT PASS 3 HOUSES TO PICK UP 14 LEARNERS AT MKHWANAZI RESIDENT THEN PROCEED STRAIGHT WITH GRAVEL ROAD FOR ABOUT 2KM THEN TURN RIGHT TO JOIN R612 THEN PROCEED STRAIGHT TO DROP OFF ALL LEARNERS AT GLENMAIZE PRIMARY SCHOOL.

8)

2ND LOAD

THEN FROM GLENMAIZE PRIMARY SCHOOL TURN BACKTO R612 PROCEED STRAIGHT PASS CLIFTON FARM AND PROCEED PASS CARTER BROWN AND MAKE A U-TURN TO PICK UP 15 LEARNERS AT MABEDLANA FARM THEN TURN BACK TO R612 PROCEED STRAIGHT TILL REACH GLENMAIZE PRIMARY SCHOOL TO DROP OFF ALL LEARNERS.

THEN PARK OUTSIDE THE SCHOOL AND WAIT FOR SCHOOL DEPARTURE AND USE THE SAME ROUTE IN THE AFTERNOON TO DROP THEM AT THEIR HOMES.



LGKZNG48-2019-MAR

**REGION: ALL** 

1) Application Number: APP0104318

3) Applicant: AM MDLADLA ID NO. 7410106656089

**Association: NOT AVAILABLE** 

2) Gazette Number: LGKZNG48-2019-MAR

4) Applicant Address: PO BOX 3067

IMBALI

**PIETERMARITZBURG** 

3201

Existing Licence Holder: NOT APPLICABLE 6) Existing Licence Holder Address:

NOT APPLICABLE

7) Type of application: NEW OPERATING LICENCE

8) Operating Licence Number: NOTAVAILABLE

Vehicle Type: OTHER 10) 1 X 0 (SEATED)

11) Region: UMGUNGUNDLOVU

**ID NO. NOT APPLICABLE** 

12.1 SCHOLARS AND THEIR PERSONAL EFFECTS:

START AT R612 WARD 7 HIGHFLATS TURN TO MASKHOSANA ROAD D2391 PICK UP GO STRAIGHT WITH THE ROAD PICKING UP STOP AFTER STOP PROCEED TO STRAIGHT USING THE SAME ROAD TO SOUL PRIMARY SCHOOL DROP OFF SOME LEARNERS. FROM THERE TAKE ROAD D959 DESAR PICK UP AND RETURN TO R612 AND CROSS D136 TO D84 AND DROP OFF AT HLUTHANKUNGA PRIMARY SCHOOL THEN USE THE SAME ROUTE IN THE AFTERNOON WHEN GOING BACK HOME TO DROP EACH LEARNER AT THEIR STATION.



LGKZNG48-2019-MAR

**REGION: ALL** 

1) Application Number: APP0107123

Applicant: TB DLAMINI ID NO. 7208125686081

3)

**Association: BHOOLAS TAXI ASSOCIATION** 

2) Gazette Number: LGKZNG48-2019-MAR

4) Applicant Address: 123 LINNET ROAD WOODHAVEN PARK MONTCLAIR KWAZULU NATAL

4004

5) Existing Licence Holder: NOT APPLICABLE

**ID NO. NOT APPLICABLE** 

6) Existing Licence Holder Address:

NOT APPLICABLE

7) Type of application: ADD AUTHORISATIONS/ROUTES 8)

Operating Licence Number: LGKZN1403001473

9) Vehicle Type: MINIBUS 10) 1 X 15 (SEATED) + 0 (STANDING)

11) Region: GREATER NORTH

12.1 BHOOLAS TO GATEWAY

FROM BHOOLAS TAXI RANK, RIGHT TO INDUSTRIAL PARK ROAD, LEFT TO M25, LEFT TO N2, RIGHT TO M41, OFF RAMP TO MILLENNIUM ROAD AND TURN LEFT TO GATEWAY TAXI RANK AND RETURN ON

THE SAME ROUTE.

12.2 BHOOLAS TO CORNUBIA INDUSTRIAL

FROM BHOOLAS TAXI RANK, TO INDUSTRIAL PARK ROAD, PICK AND DROP, LEFT TO M25, PICK AND DROP, PROCEED AND TURN LEFT R102, INTO CHRIS HANI ROAD, RIGHT TO SYRINGA ROAD, PICK UP PASSENGERS, LEFT TO BELLA DONNA, PICK UP PASSENGER, RIGHT TO CRASSULLA, RETURN ALONG CRASSULA, AND TURN RIGHT TO BELLA DONNA, PICK UP PASSENGERS, LEFT TO OTTO ROAD, PICK UP PASSENGERS, INTO JG CHAMPION ROAD, (M26), PICK UP AND DROP PASSENGERS, RIGHT TO

INDUSTRIAL PARK ROAD AND THEN TURN RIGHT INTO BHOOLAS TAXI RANK.

12.3 BHOOLAS TO LA LUCIA

FROM BHOOLAS TAXI RANK, RIGHT TO INDUSTRIAL PARK ROAD, PICK UP PASSENGERS, LEFT AND JOIN M25, LEFT TO R102, RIGHT TO OLD NORTH COAST ROAD, LEFT TO SNEEZWOOOD ROAD, LEFT TO SAGE WOOD LANE, RIGHT TO UMHLANGA ROCKS DRIVE, RIGHT TO ADDISON DRIVE, RIGHT TO WILLIAM CAMPBELL DRIVE LEFT TO ARMSTRONG AVENUE INTO LA LUCIA TAXI RANK AND RETURN ON

THE SAME ROUTE.

12.4 BHOOLAS TO UMHLANGA ROCKS

FROM BHOOLAS TAXI RANK, RIGHT TO INDUSTRIAL PARK ROAD, LEFT TO M25, LEFT TO N2, RIGHT TO M41, OFF-RAMP AND TURN LEFT TO M12, INTO THE TRAFFIC CIRCLE, RIGHT TO UMHLANGA ROCKS DRIVE, LEFT TO LAGOON DRIVE, INTO TANAGER WAY TAXI RANK AND RETURN ON THE SAME ROUTE.

3)



**GAZETTE** 

LGKZNG48-2019-MAR

**REGION: ALL** 

1) **Application Number: APP0107125** 

Applicant: TB DLAMINI ID NO. 7208125686081

**Association: BHOOLAS TAXI ASSOCIATION** 

2) Gazette Number: LGKZNG48-2019-MAR

4) **Applicant Address:** 123 LINNET ROAD WOODHAVEN PARK **MONTCLAIR KWAZULU NATAL** 

4004

Existing Licence Holder: NOT APPLICABLE

**ID NO. NOT APPLICABLE** 

6) **Existing Licence Holder Address:** 

NOT APPLICABLE

7) Type of application: ADD AUTHORISATIONS/ROUTES **Operating Licence Number:** LGKZN1403001312

9) Vehicle Type: MINIBUS 10)

11) Region: GREATER NORTH

1 X 14 (SEATED) + 0 (STANDING)

12.1 **BHOOLAS TO GATEWAY** 

FROM BHOOLAS TAXI RANK, RIGHT TO INDUSTRIAL PARK ROAD, LEFT TO M25, LEFT TO N2, RIGHT TO M41, OFF RAMP TO MILLENNIUM ROAD AND TURN LEFT TO GATEWAY TAXI RANK AND RETURN ON THE SAME ROUTE

8)

12.2 BHOOLAS TO CORNUBIA INDUSTRIAL

> FROM BHOOLAS TAXI RANK, TO INDUSTRIAL PARK ROAD, PICK AND DROP, LEFT TO M25, PICK AND DROP, PROCEED AND TURN LEFT R102, INTO CHRIS HANI ROAD, RIGHT TO SYRINGA ROAD, PICK UP PASSENGERS. LEFT TO BELLA DONNA. PICK UP PASSENGER. RIGHT TO CRASSULLA. RETURN ALONG CRASSULA, AND TURN RIGHT TO BELLA DONNA, PICK UP PASSENGERS, LEFT TO OTTO ROAD, PICK UP PASSENGERS, INTO JG CHAMPION ROAD,(M26), PICK UP AND DROP PASSENGERS, RIGHT TO INDUSTRIAL PARK ROAD AND THEN TURN RIGHT INTO BHOOLAS TAXI RANK.

12.3 BHOOLAS TO LA LUCIA

> FROM BHOOLAS TAXI RANK, RIGHT TO INDUSTRIAL PARK ROAD, PICK UP PASSENGERS, LEFT AND JOIN M25, LEFT TO R102, RIGHT TO OLD NORTH COAST ROAD, LEFT TO SNEEZWOOOD ROAD, LEFT TO SAGE WOOD LANE, RIGHT TO UMHLANGA ROCKS DRIVE, RIGHT TO ADDISON DRIVE, RIGHT TO WILLIAM CAMPBELL DRIVE LEFT TO ARMSTRONG AVENUE INTO LA LUCIA TAXI RANK AND RETURN ON THE SAME ROUTE

12.4 BHOOLAS TO UMHLANGA ROCKS

> FROM BHOOLAS TAXI RANK, RIGHT TO INDUSTRIAL PARK ROAD, LEFT TO M25, LEFT TO N2, RIGHT TO M41, OFF-RAMP AND TURN LEFT TO M12, INTO THE TRAFFIC CIRCLE, RIGHT TO UMHLANGA ROCKS DRIVE, LEFT TO LAGOON DRIVE, INTO TANAGER WAY TAXI RANK AND RETURN ON THE SAME ROUTE.



LGKZNG48-2019-MAR

REGION: ALL

1) Application Number: APP0107314

3) Applicant: SE LUWACA ID NO. 6907040544082

Association: AMAOTI TAXI OWNERS ASSOCIATION

2) Gazette Number: LGKZNG48-2019-MAR

4) Applicant Address: 29 UPFIELD CLOSE NEWLANDS WEST DURBAN

4037

5) Existing Licence Holder: FP SHANGASE

**ID NO.** 5301220701087

6) Existing Licence Holder Address: B884 KWAMASHU TOWN SHIP PO KWAMASHU

**Operating Licence Number: 1270723** 

4360

7) Type of application: DECEASED TRANSFER AND

CONVERSION

**10)** 1 X 15 (SEATED) + 0 (STANDING)

9) Vehicle Type: MINIBUS

11) Region: GREATER NORTH

12.1 AMAOTI TO DURBAN CBD

FROM ANY OF THE INNER CIRCLE POINTS / INFORMAL RANKS (AMAOTI), ON ROAD D403, (MFEKA'S KRAAL), ALONG D403, PASSING LANGALIBALELE SCHOOL, LEFT INTO MAIN ROAD 93, ALONG MR93, INTO KWAMASHU HIGHWAY (M25), INTO NORTH COAST ROAD (R102), ALONG NORTH COAST ROAD INTO UMGENI ROAD, LEFT INTO ARGYLE ROAD, RIGHT INTO BRICKHILL ROAD, INTO POINT ROAD, OFFLOADING PASSENGERS ALONG POINT ROAD, TURN RIGHT INTO BAY TERRACE, RIGHT INTO STANGER STREET, LEFT INTO ORDNANCE ROAD, LEFT INTO SOLDIER'S WAY, RIGHT INTO QUEEN STREET, RIGHT INTO FIELD STREET - (AND PROCEED TO SOLDIER'S WAY TAXI RANK, OR, LEFT INTO LEOPOLD STREET, RIGHT INTO WARWICK AVENUE, INTO CENTENARY ROAD AND PROCEED TO CENTENARY ROAD TAXI RANK). AND RETURN TO AMAOTI ALONG ROUTE 1.5 TO 1.8.

8)

12.2 1. AMAOTI TO CROSS ROADS (KWAMASHU).

FROM AMAOTI (INNER CIRCLE POINTS), ALONG D403 PASS LANGALIBALELE SCHOOL, LEFT INTO MAIN ROAD 93, ALONG MR93, INTO KWAMASHU HIGHWAY (M25), TURN LEFT INTO THE OFF-RAMP TO MALANDELA ROAD / MR93 (CROSS ROADS) TAXI RANK AND RETURN ALONG THE SAME ROUTE.

RETURN ROUTE 4

4.2. KWAMASHU CROSS ROADS TO AMAOTI

FROM KWAMASHU CROSS ROADS TAXI RANK (CORNER OF MALANDELA ROAD / MR93), INTO MALANDELA ROAD, LEFT INTO THE ON-RAMP TO KWAMASHU HIGHWAY (M25), INTO MAIN ROAD 93, ALONG MAIN ROAD 93, TURN RIGHT INTO D403, ALONG D403, PASSING LANGALIBALELE SCHOOL AND PROCEED TO ANY OF THE INNER CIRCLE POINTS / INFORMAL RANKS ON ROAD D403 IN AMAOTI.

12.5

EMTSHEBHENI TO KWA-MASHU MENS HOSTEL

OF JABULA ROAD AND NTOKOZO ROAD.



# GAZETTE

LGKZNG48-2019-MAR

**REGION: ALL** 

1) **Application Number: APP0108629** 2) Gazette Number: LGKZNG48-2019-MAR **Applicant: BR NCANANA** 3) 4) Applicant Address: **ID NO.** 6611135484085 66 HAVILLAND CRESCENT Association: INANDA-CROSSROADS TAXI **MAYVILLE** ASSOCIATION DURBAN **KWA-ZULU NATAL** 4310 Existing Licence Holder: NOT APPLICABLE 6) **Existing Licence Holder Address: ID NO. NOT APPLICABLE NOT APPLICABLE** Type of application: NEW OPERATING LICENCE 8) 7) **Operating Licence Number: NOTAVAILABLE** 9) Vehicle Type: MINIBUS 10) 1 X 15 (SEATED) + 0 (STANDING) 11) Region: GREATER NORTH 12.1 INANDA TO BRIDGE CITY FROM EMTSHEBHENI TAXI RANK ALONG M25 TURN RIGHT TO DALMENY ROAD,LEFT TO RAILWAY ROAD, LEFT TO RAILWAY ROAD TO BRIDGE CITY OFF-LOADAND PICK UP PASSENGERS BACK TO RAILWAY ROAD RIGHT TO DLMENY ROAD TAKE LEFT TO M25 BACK TO EMTSHEBHENI TAXI RANK. 12.2 FROM EMTSHEBENI TAXI RANK USING ROUTE TO M25 EMTSHEBHENI TAXI RANK AND TO AREAS DESCRIBED ABOVE TO TONGAAT TAXI RANK PROCEED ALONG NTOKOZO ROAD, RIGHT MUSA ROAD, RIGHT MALANDELA ROAD, INTO HANSLET ROAD, RIGHT ABERDARE DRIVE, RIGHT PHOENIX HIGHWAY, PASS MAHATMA GHANDI MEMORIAL HOSPITAL LEFT R102, TURN RIGHT PHOENIX HIGHWAY, LEFT R102, RIGHT INANDA ROAD, LEFT IRELAND STREET, DROP OFF AT VERULAM TAXI RANK. TURN AROUND AT THE RANK AND PROCEED ON IRELAND STREET, RIGHT INANDA, RIGHT R102, LEFT INTO MARKET LANE AND PROCEED TO TONGAAT TAXI RANK AND RETURN BACK ON THE SAME ROUTE TO VERULAM TAXI RANK PROCEED ALONG NTOKOZO ROAD, RIGHT MUSA ROAD, RIGHT MALANDELA ROAD, RIGHT INTO M25 ALONG M25, LEFT INTO R102, TURN RIGHT PHOENIX HIGHWAY, LEFT INTO R102, RIGHT INANDA ROAD, LEFT TURN IRELAND STREET DROP OFF AT VERULAM TAXI RANK AND RETURN THE SAME ROUTE. EMTSHEBENI TO MOLWENI VIA EMEPHINI & GWALA 'S HOUSE 12.3 FROM EMTSHEBHENI TAXI RANK ON M25, STRAIGHT TO P138, LEFT DALMEY MAIN ROAD UNTIL EMEPHINI DAM AND RETURN BACK ON THE SAME ROUTE. FROM EMTSHEBHENI TAXI RANK M25, STRAIGHT TO P138 TURNING AT THE INTERSECTION P138 AND MOLWENI ROAD AT GWALA'S HOUSE AND RETURN BACK ON THE SAME ROUTE 12.4 EMTSHEBHENI TO KWA-MASHU CROSSROADS FROM EMTSHEBENI TAXI, RIGHT ALONG M25, RIGHT MALANDELA ROAD RIGHT TO CROSSROADS TAXI RANK.

FROM: EMTSHEBENI TAXI RANK TO KWAMASHU MENS HOSTEL RIGHT TO MALANDELA ROAD, LEFT INTO MUSA ROAD, LEFT INTO JABULA ROAD AND PROCEED TO THE END POINT AT THE INTERSECTION



LGKZNG48-2019-MAR

**REGION: ALL** 

### 12.6 EMTSHEBHENI PICK UP POINTS.

PICK UP POINT ONE.

FROM EMTSHEBHENI TAXI RANK ON M25 PROCEED TO P138 LEFT TO KING BHEKUZULU ROAD, PROCEED TO NAMIBIA FROM NAMIBIA BACK TO BHEKUZULU ROAD, JOIN P138, TURN RIGHT TO M25 AND BACK EMTSHEBHENI TAXI RANK.

PICK UP POINT TWO.

FROM EMTSHEBHENI TAXI RANK ON M25,STRAIGHT TO P138, LEFT TO DALMENY MAIN ROAD UNTIL EMEPHINI DAM, FROM EMEPHINI DAM BACK TO DALMENY MAIN ROAD TURN RIGHT TO P138 JOIN M25 BACK TO EMTSHEBHENI TAXI RANK.

PICK UP POINT THREE.

FROM EMTSHEBHENI TAXI RANK ON M25, STRAIGHT TO P138 TURNING AT THE INTERSECTION P138 AND MOLWENI ROAD AT GWALA'S HOUSE BACK TO P138 JOIN M25 BACK TO EMTSHEBHENI TAXI RANK.

#### 12.7 EMTSHEBHENI TO EMTSHEBHENI

FROM EMTSHEBHENI TAXI RANK ON M25, STRAIGHT TO P138, TURN RIGHT ON UNNAMED ROAD, PASS OLD POST OFFICE UNTIL GOGO VUMA STORE, RIGHT TO P100 RIGHT M27, LEFT M25 AND RIGHT INTO EMTSHEBHENI TAXI RANK.

PICK UP POINT TWO.

FROM EMTSHEBHENI TAXI RANK ON M25, RIGHT TO UNNAMED ROAD TO CONGO AND RETURN BACK UNNAMED ROAD TURN RIGHT TO M27 RIGHT TO M25 BACK TO EMTSHEBHENI.

PICK UP POINT THREE.

FROM EMTSHEBHENI TAXI RANK ON M25, RIGHT TO M27, LEFT ON UNNAMED ROAD UNTIL NYONITHWELENYE AND RETURN TO UNNAMED ROAD BACK TO M27 JOIN M25 BACK TO EMTSHEBHENI TAXI RANK.

PICK UP POINT FOUR.

FROM EMTSHEBHENI TAXI RANK ON M25, RIGHT TO UNNAMED ROAD TO EMATIKWE EXTENSION, PASS MBONAMBI GENERAL DEALER UNTIL SS STORE AND RETURN BACK TO UNNAMED ROAD PASS MBONAMBI GENERAL DEALER, LEFT TO M27 JOIN M25 BACK TO EMTSHEBHENI TAXI RANK.

PICK UP POINT FIVE.

FROM EMTSHEBHENI TAXI RANK ON M25, RIGHT INTO M27, PROCEED TO ETAFULENI/ EKUKHANYENI AND RETURN BACK TO M27 JOIN M25 BACK TO EMTSHEBHENI TAXI RANK.

PICK UP POINT SIX.

FROM EMTSHEBHENI TAXI RANK ON M25,RIGHT INTO M27, TURN RIGHT ON THE UNNAMED ROAD BETWEEN SS STORE & NGOQOKAZI,RETURN BACK FROM NGOQOKAZI JOIN UNNAMED ROAD LEFT TO M27 JOIN M25 BACK EMTSHEBHENI RANK.

### 12.8 EMTSHEBHENI TO KWAMASHU TAXI RANK

FROM EMTSHEBHENI TAXI RANK INTO M25 (CURNICK NDLOVU HIGHWAY) PICK UPMPASSENGERS, LEFT TO 108818 PICK UP PASSENGERS, RIGHT TO 108466 PICK UP PASSENGERS, THEN LEFT TO CURNICK NDLOVU HIGHWAY PICK UP PASSENGERS, LEFT TO NTOMBI BIKO STREET PICK UP PASSENGERS, LEFT TO XOLANI MNGADI AVENUE PICK UP PASSENGERS, LEFT TO NTOMBI STREET, LEFT TO M25, LEFT TO INDUSTRIAL PARK ROAD SET DOWN PASSENGERS, RIGHT TO ABERDARE DRIVE SET DOWN PASSENGERS, INTO HUNSLET DRIVE, JOIN MALANDELA ROAD, RIGHT TO KWAMASHU CROSSROADS TAXI RANK AND RETURN ON THE SAME ROUTE.



LGKZNG48-2019-MAR

**REGION: ALL** 

### 12.9 EMTSHEBHENI TO KWA MASHU HOSTEL

FROM EMTSHEBHENI TAXI RANK INTO M25 (CURNICK NDLOVU HIGHWAY) PICK UP PASSENGERS, LEFT TO 108818 PICK UP PASSENGERS, RIGHT TO 108466 PICK UP PASSENGERS, LEFT TO CURNICK NDLOVU HIGHWAY PICK UP PASSENGERS, LEFT TO NTOMBI BIKO STREET PICK UP PASSENGERS, LEFT TO XOLANI MNGADI AVENUE PICK UP PASSENGERS, LEFT TO NTOMBI STREET, LEFT TO M25 PICK UP AND SET DOWN PASSENGERS, LEFT TO MALANDELA ROAD SET DOWN PASSENGERS, JOIN MUSA ROAD SET DOWN PASSENGERS, LEFT TO JABULA ROAD, JOIN NTOKOZO ROAD INTO KWAMASHU HOSTEL AND RETURN ON THE SAME ROUTE.

#### 12.10 EMTSHEBHENI TO MOUNT EDGECOMBE

FROM EMTSHEBHENI TAXI RANK INTO M25 (CURNICK NDLOVU HIGHWAY) PICK UP PASSENGERS LEFT TO 108818 PICK UP PASSENGERS, RIGHT TO 108466 PICK UP PASSENGERS, LEFT TO CURNICK NDLOVU HIGHWAY PICK UP PASSENGERS, LEFT TO NTOMBI BIKO STREET PICK UP PASSENGERS, LEFT TO XOLANI MNGADI AVENUE PICK UP PASSENGERS, LEFT TO NTOMBI STREET, LEFT TO M25, TO R102, PASS WHITEHOUSE, RIGHT TO SIPHOSETHU ROAD SET DOWN PASSENGERS, LEFT TO HILLHEAD DRIVE SET DOWN PASSENGERS TO GOLF COURSE DRIVE, LEFT TO SIPHOSETHU ROAD SET DOWN PASSENGERS, BACK TO R102, INTO N103 ON STREET TAXI RANK AND RETURN ON THE SAME ROUTE.

#### 12.11 EMTSHEBHENI TO PHOENIX PLAZA

FROM EMTSHEBHENI TAXI RANK INTO M25 (CURNICK NDLOVU HIGHWAY) PICK UP PASSENGERS, LEFT TO 108818 PICK UP PASSENGERS, RIGHT TO 108466 PICK UP PASSENGERS, LEFT TO CURNICK NDLOVU HIGHWAY PICK UP PASSENGERS, LEFT TO NTOMBI BIKO STREET PICK UP PASSENGERS, LEFT TO XOLANI MNGADI AVENUE PICK UP PASSENGERS, RIGHT TO JUBA BLOSE STREET PICK UP PASSENGERS, RIGHT TO PAT MARSHALL STREET, RIGHT TO FERN DRIVE, RIGHT TO FARNHAM DRIVE SET DOWN PASSENGERS, LEFT TO LENHAM DRIVE, LEFT TO PHOENIX HIGHWAY, RIGHT TO PARTHENON STREET, LEFT TO PANDORA STREET TO RANK 470 – 479 AND RETURN ON THE SAME ROUTE.



LGKZNG48-2019-MAR

**REGION: ALL** 

1) Application Number: APP0108705

3) Applicant: 
MLALAZI TRADING AND MULTI-PURPOSE 4) PRIMARY CO-OPERATIVE LIMITED

**ID NO.** 2010/001997/24

Association: NOT AVAILABLE

5) Existing Licence Holder: NOT APPLICABLE

**ID NO. NOT APPLICABLE** 

2) Gazette Number: LGKZNG48-2019-MAR

4) Applicant Address: PO BOX 5044 ESHOWE 3815

6) Existing Licence Holder Address:

NOT APPLICABLE

7) Type of application: NEW OPERATING LICENCE 8) Operating Licence Number: NOTAVAILABLE

9) Vehicle Type: BUS 10) 1 X 66 (SEATED) + 25 (STANDING)

11) Region: UTHUNGULU

12.1 | 008 QEDUMONA STORE TO ESHOWE RANK END 17.1 KM

QEDUMONA STORE (S28.93857 E31.37776). GET ON UNPAVED ROAD AND DRIVE EAST. TURN RIGHT ONTO UNPAVED ROAD 472 M. TURN LEFT ONTO UNPAVED ROAD 2.5 KM. TURN LEFT ONTO WINDHAM RD 11.0 KM. TURN RIGHT ONTO KANGELA ST 12.0 KM. TURN RIGHT ONTO OSBORN RD 15.4 KM. ENTER ROUNDABOUT OSBORN RD 15.8 KM. TAKE THE 3RD LEFT ONTO OSBORN RD 15.8 KM. TURN RIGHT ONTO ROAD 16.6 KM. ESHOWE RANK ENTRANCE 16.6 KM. GET ON ROAD AND DRIVE NORTHWEST 16.6 KM. ESHOWE RANK END (S28.89723 E31.46279) 17.1 KM.

008.1 ESHOWE RANK START TO QEDUMONA STORE 17.4 KM

ESHOWE RANK START (S28.89711 E31.46254). GET ON ROAD AND DRIVE SOUTH. ESHOWE RANK EXIT 321 M. TURN LEFT ONTO MAIN ST 325 M. ENTER ROUND ABOUT 566 M. TAKE THE 2ND LEFT ONTO OSBORN RD 587 M. ENTER ROUNDABOUT OSBORN RD 1.6 KM. TAKE THE 1ST LEFT ONTO OSBORN RD 1.6 KM. TURN LEFT ONTO KANGELA ST 2.0 KM. TURN LEFT ONTO WINDHAM RD 5.4 KM. TURN RIGHT ONTO D356 6.4 KM. KEEP LEFT ONTO MATHIBELANA 12.6 KM. TURN RIGHT ONTO UNPAVED ROAD 14.9 KM. QEDUMONA STORE (S28.93857 E31.37776) 17.4 KM.

011 GCININHLIZIYO TO ESHOWE RANK END 26.9 KM

GCININHLIZIYO (S28.79365 E31.37345). GET ON UNPAVED ROAD AND DRIVE NORTH. UNPAVED ROAD2 5.7 KM

TURN LEFT ONTO [TAR] 9.0 KM. GET ON KANGELA ST AND DRIVE EAST 24.2 KM. TURN RIGHT ONTO OSBORN RD 25.3 KM. ENTER ROUNDABOUT OSBORN RD 25.6 KM. TAKE THE 3RD LEFT ONTO OSBORN RD 25.7 KM. TURN RIGHT ONTO ROAD 26.5 KM. ESHOWE RANK ENTRANCE 26.5 KM. GET ON ROAD AND DRIVE NORTHWEST 26.5 KM. ESHOWE RANK END (S28.89723 E31.46279) 26.9 KM.

011.1 ESHOWE RANK START TO GCININHLIZIYO 27.2 KM

ESHOWE RANK (\$28.89711 E31.46254). GET ON ROAD AND DRIVE SOUTH. ESHOWE RANK EXIT 321 M. TURN LEFT ONTO MAIN ST 325 M. ENTER ROUNDABOUT 66 M. TAKE THE 2ND LEFT ONTO OSBORN RD 587 M. ENTER ROUNDABOUT OSBORN RD 1.6 KM. TAKE THE 1ST LEFT ONTO OSBORN RD 1.6 KM. TURN LEFT ONTO KANGELA ST 2.0 KM. TURN RIGHT ONTO NGOJE 18.2 KM. UNPAVED ROAD1 20.8 KM. GET ON UNPAVED ROAD AND DRIVE NORTHWEST 20.8 KM. GCININHLIZIYO (\$28.79365 E31.37345) 27.2 KM. 012 NKANINI TO ESHOWE RANK END 9.2 KM NKANINI (\$28.91950 E31.42518). GET ON UNPAVED ROAD AND DRIVE EAST. TURN LEFT ONTO WINDHAM RD 3.2 KM. TURN RIGHT ONTO KANGELA ST 4.2 KM. TURN RIGHT ONTO OSBORN RD 7.6 KM. ENTER ROUNDABOUT OSBORN RD 7.9 KM. TAKE THE 3RD LEFT ONTO OSBORN RD 8.0 KM. TURN RIGHT ONTO ROAD 8.8 KM. ESHOWE RANK ENTRANCE 8.8 KM. GET ON ROAD AND DRIVE NORTHWEST 8.8 KM. ESHOWE RANK END (\$28.89723 E31.46279) 9.2 KM. 012.1 ESHOWE RANK START TO NKANINI 9.6 KM

ESHOWE RANK (\$28.89711 E31.46254). GET ON ROAD AND DRIVE SOUTH. ESHOWE RANK EXIT 321 M. TURN LEFT ONTO MAIN ST 325 M. ENTER ROUNDABOUT 566 M. TAKE THE 2ND LEFT ONTO OSBORN RD 587 M. ENTER ROUNDABOUT OSBORN RD 1.6 KM. TAKE THE 1ST LEFT ONTO OSBORN RD 1.6 KM. TURN LEFT ONTO KANGELA ST 2.0 KM. TURN LEFT ONTO WINDHAM RD 5.4 KM. TURN RIGHT ONTO D356 6.4 KM. TURN LEFT ONTO UNPAVED ROAD 8.2 KM. NKANINI (\$28.91950 E31.42518) 9.6 KM.

014 KING DINIZULU LOCATION TO NKANINI 9.5 KM

KING DINIZULU LOCATION (S28.89177 E31.49227). GET ON KANGELA ST AND DRIVE WEST. TURN LEFT ONTO WINDHAM RD 5.4 KM. TURN RIGHT ONTO D356 6.4 KM. TURN LEFT ONTO UNPAVED ROAD 8.2 KM. NKANINI (S28.91950 E31.425180 9.5 KM.

102 MHTATHUZANA (MZIMELA PRIMARY) TO KING DINIZULU LOCATION 25.8 KM

MHTATHUZANA (MZIMELA PRIMARY) (S28.86660 E31.59929). GET ON UNPAVED ROAD AND DRIVE WEST. UNPAVED ROAD7 2.3 KM. GET ON UNPAVED ROAD AND DRIVE SOUTHWEST 2.3 KM. TURN LEFT ONTO P230 11.0 KM. TURN LEFT ONTO R66 15.1 KM. TURN LEFT ONTO KANGELA ST 21.4 KM. ZWELITHINI HIGH 24.0 KM. TURN RIGHT ONTO ROAD 24.0 KM. TURN RIGHT ONTO NKANYEZI ST 24.3 KM.



LGKZNG48-2019-MAR

**REGION: ALL** 

GCWALULWLAZI HIGH 24.5 KM. GET ON NKANYEZI ST AND DRIVE WEST 24.5 KM. TURN RIGHT ONTO KING DINIZULU RD 24.7 KM. TURN LEFT ONTO INKOSI NDWANDWE RD 25.2 KM. UMBAMBISWANO HIGH 25.3 KM. GET ON INKOSI NDWANDWE RD AND DRIVE SOUTHWEST 25.3 KM. KING DINIZULU LOCATION (S28.89177 E31.49227) 25.8 KM.

102.1 KING DINIZULU LOCATION TO MHTATHUZANA (MZIMELA PRIMARY) 22.6 KM

KING DINIZULU LOCATION (S28.89177 E31.49227). GÈT ON KANGELA ST ÁND DRIVE WEST. TURN RIGHT ONTO R66 1.3 KM. TURN RIGHT ONTO P230 7.6 KM. TURN RIGHT ONTO UNPAVED ROAD 11.6 KM. TURN RIGHT ONTO UNPAVED ROAD 17.6 KM. UNPAVED ROAD7 20.3 KM. GET ON UNPAVED ROAD AND DRIVE NORTHEAST 20.3 KM. MHTATHUZANA (MZIMELA PRIMARY) (S28.86660 E31.59929) 22.6 KM.

102.2 ESHOWE RANK START TO MHTATHUZANA (MZIMELA PRIMARY) 24.0 KM

ESHOWE RANK START (\$28.89711 E31.46254). GÈT ON ROAD AND DRIVE SOUTH. ESHOWE RANK EXIT 321 M. TURN LEFT ONTO MAIN ST 325 M. ENTER ROUNDABOUT 566 M. TAKE THE 2ND LEFT ONTO OSBORN RD 587 M. ENTER ROUNDABOUT OSBORN RD 1.6 KM. TAKE THE 1ST LEFT ONTO OSBORN RD 1.6 KM. TURN RIGHT ONTO KANGELA STREET 2.0 KM. TURN LEFT ONTO R66 2.7 KM. TURN RIGHT ONTO P230 9.0 KM. TURN RIGHT ONTO UNPAVED ROAD 13.1 KM. TURN RIGHT ONTO UNPAVED ROAD 19.0 KM. UNPAVED ROAD4 21.8 KM. GET ON UNPAVED ROAD AND DRIVE SOUTHEAST 21.8 KM. MHTATHUZANA (MZIMELA PRIMARY) (\$28.86660 E31.59929) 24.0 KM.

103 ESIQWQENI TO ESHOWE RANK END 14.1 KM

ESIQWQENI (S28.85060 E31.53300). GET ON UNPAVED ROAD AND DRIVE WEST. TURN RIGHT ONTO UNPAVED ROAD 3.0 KM. TURN LEFT ONTO R66 5.7 KM. TURN RIGHT ONTO KANGELA ST 11.8 KM. TURN LEFT ONTO OSBORN RD 12.5 KM. ENTER ROUNDABOUT OSBORN RD 12.8 KM. TAKE THE 3RD LEFT ONTO OSBORN RD 12.9 KM. TURN RIGHT ONTO ROAD 13.7 KM. ESHOWE RANK ENTRANCE13.7 KM. GET ON ROAD AND DRIVE NORTHWEST 13.7 KM. ESHOWE RANK END (S28.89723 E31.46279) 14.1 KM. 103.1 ESHOWE RANK START TO ESIQWQENI 14.5 KM

ESHOWE RANK START (\$28.89711 E31.46254). GET ON ROAD AND DRIVE SOUTH. ESHOWE RANK EXIT 321 M. TURN LEFT ONTO MAIN ST 325 M. ENTER ROUNDABOUT 566 M. TAKE THE 2ND LEFT ONTO OSBORN RD 587 M. ENTER ROUNDABOUT OSBORN RD 1.6 KM. TAKE THE 1ST LEFT ONTO OSBORN RD 1.6 KM. TURN RIGHT ONTO KANGELA ST 2.0 KM. TURN LEFT ONTO R66 2.7 KM. TURN RIGHT ONTO UNPAVED ROAD 8.6 KM. UNPAVED ROAD6 8.7 KM. GET ON UNPAVED ROAD AND DRIVE SOUTHEAST 8.7 KM. TURN RIGHT ONTO UNPAVED ROAD 8.7 KM. TURN LEFT ONTO UNPAVED ROAD 12.5 KM. ESIQWQENI (\$28.85060 E31.53300) 14.5 KM.

103.2 ESIQWQENI TO ESHOWE RANK END VIA HOSPITAL 15.8 KM

ESIQWQENI (\$28.85060 E31.53300). GET ON UNPAVED ROAD AND DRIVE WEST. TURN RIGHT ONTO UNPAVED ROAD 3.0 KM. TURN LEFT ONTO R66 5.7 KM. TURN RIGHT ONTO KANGELA ST 11.8 KM. ESHOWE HOSPITAL (\$28.88877 E31.46598) 13.2 KM. TURN LEFT ONTO CLARKE ST 13.3 KM. ESHOWE HOSPITAL TURN AROUND 13.3 KM. PERFORM A U-TURN BACK ONTO CLARKE ST 13.3 KM. TURN RIGHT ONTO KANGELA ST 13.4 KM. TURN RIGHT ONTO OSBORN RD 14.2 KM. ENTER ROUNDABOUT OSBORN RD 14.5 KM. TAKE THE 3RD LEFT ONTO OSBORN RD 14.6 KM. TURN RIGHT ONTO ROAD 15.4 KM. ESHOWE RANK ENTRANCE 15.4 KM. GET ON ROAD AND DRIVE NORTHWEST 15.4 KM. ESHOWE RANK END (\$28.89723 E31.46279) 15.8 KM.

104 DANGWENI TO ESHOWE RANK END 13.0 KM

DANGWENI (\$28.80734 E31.50772). GET ON UNPAVED ROAD AND DRIVE SOUTHEAST. TURN RIGHT ONTO R66 59 M. TURN RIGHT ONTO KANGELA ST 10.6 KM. TURN LEFT ONTO OSBORN RD11.3 KM. ENTER ROUNDABOUT OSBORN RD 11.7 KM. TAKE THE 3RD LEFT ONTO OSBORN RD 11.7 KM. TURN RIGHT ONTO ROAD 12.5 KM. ESHOWE RANK ENTRANCE 12.5 KM. GET ON ROAD AND DRIVE NORTHWEST 12.5 KM. ESHOWE RANK END (\$28.89723 E31.46279) 13.0 KM.

104.1 ESHOWE RANK START TO DANGWENI 13.3 KM

ESHOWE RANK START (\$28.89711 E31.46254). GET ON ROAD AND DRIVE SOUTH. ESHOWE RANK EXIT 321 M. TURN LEFT ONTO MAIN ST 325 M. ENTER ROUNDABOUT 566 M. TAKE THE 2ND LEFT ONTO OSBORN RD 587 M. ENTER ROUNDABOUT OSBORN RD 1.6 KM. TAKE THE 1ST LEFT ONTO OSBORN RD 1.6 KM. TURN RIGHT ONTO KANGELA ST 2.0 KM. TURN LEFT ONTO R66 2.7 KM. TURN LEFT ONTO UNPAVED ROAD 13.3 KM. DANGWENI (\$28.80734 E31.50772) 13.3 KM.

105 ESHOWE RANK START TO KING DINIZULU LOCATION 7.1 KM ESHOWE RANK START (S28.89711 E31.46254). GET ON ROAD AND DRIVE SOUTH. ESHOWE RANK EXIT 21 M. TURN LEFT ONTO MAIN ST 325 M. ENTER ROUNDABOUT 566 M. TAKE THE 2ND LEFT ONTO OSBORN RD 587 M. ENTER ROUNDABOUT OSBORN RD 1.6 KM. TAKE THE 1ST LEFT ONTO OSBORN RD 1.6 KM. TURN RIGHT ONTO KANGELA ST 2.0 KM. TURN LEFT ONTO INKOSI NDWANDWE RD 3.9 KM. UMBAMBISWANO HIGH 4.4 KM. GET ON INKOSI NDWANDWE RD AND DRIVE NORTHEAST 4.4 KM. TURN RIGHT ONTO NDLEA ST 4.6 KM. TURN LEFT ONTO NKANYEZI ST 5.1 KM. GCWALULWLAZI HIGH 5.2 KM. GET ON NKANYEZI ST AND DRIVE EAST 5.2 KM. TURN LEFT ONTO ROAD 5.4 KM. ZWELITHINI HIGH 5.7 KM. TURN RIGHT ONTO BEREA 5.7 KM. KING DINIZULU LOCATION (S28.89177 E31.49227) 7.1 KM.

105.1 KING DINIZULU LOCATION TO ESHOWE RANK END 3.6 KM

KING DINIZULU LOCATION (S28.89177 E31.49227). GET ON KANGELA ST AND DRIVE WEST. TURN LEFT



LGKZNG48-2019-MAR

**REGION: ALL** 

ONTO OSBORN RD 2.0 KM. ENTER ROUNDABOUT OSBORN RD 2.3 KM. TAKE THE 3RD LEFT ONTO OSBORN RD 2.3 KM. TURN RIGHT ONTO ROAD 3.1 KM. ESHOWE RANK ENTRANCE 3.1 KM. GET ON ROAD AND DRIVE NORTHWEST 3.1 KM. ESHOWE RANK END (\$28.89723 E31.46279) 3.6 KM. 105.2 ESHOWE HOSPITAL TO KING DINIZULU LOCATION 6.1 KM

ESHOWE HOSPITAL (\$28.88877 E31.46598). GET ON KANGELA ST AND DRIVE WEST. TURN LEFT ONTO CLARKE ST 78 M. ESHOWE HOSPITAL TURN AROUND 131 M. PERFORM A U-TURN BACK ONTO CLARKE ST 134 M. TURN RIGHT ONTO KANGELA ST 184 M. TURN LEFT ONTO INKOSI NDWANDWE RD 2.9 KM. UMBAMBISWANO HIGH 3.4 KM. GET ON INKOSI NDWANDWE RD AND DRIVE NORTHEAST 3.4 KM. TURN RIGHT ONTO NDLEA ST 3.6 KM. TURN LEFT ONTO NKANYEZI ST 4.1 KM. GET ON NKANYEZI ST AND DRIVE EAST 4.3 KM. TURN LEFT ONTO ROAD 4.4 KM. ZWELITHINI HIGH 4.7 KM. TURN RIGHT ONTO BEREA 4.7 KM. KING DINIZULU LOCATION (\$28.89177 E31.49227) 6.1 KM.

105.3 KING DINIZULU LOCATION TO ESHOWE HOSPITAL 5.9 KM

KING DINIZULU LOCATION (S28.89177 E31.49227). GET ON INKOSI NDWANDWE RD AND DRIVE NORTHEAST. UMBAMBISWANO HIGH 458 M. GET ON INKOSI NDWANDWE RD AND DRIVE NORTHEAST 458 M. TURN RIGHT ONTO NDLEA ST 637 M. TURN LEFT ONTO NKANYEZI ST 1.1 KM. GCWALULWLAZI HIGH 1.3 KM. GET ON NKANYEZI ST AND DRIVE EAST 1.3 KM. TURN LEFT ONTO ROAD 1.5 KM. ZWELITHINI HIGH 1.8 KM. TURN RIGHT ONTO BEREA 1.8 KM. ESHOWE HOSPITAL (S28.88877 E31.46598) 5.9 KM

105.4 ESHOWE RANK START TO KING DINIZULU LOCATION VIA HOSPITAL 8.8 KM ESHOWE RANK START (S28.89711 E31.46254). GET ON ROAD AND DRIVE SOUTH. ESHOWE RANK EXIT 321 M

TURN LEFT ONTO MAIN ST 325 M. ENTER ROUNDABOUT 566 M. TAKE THE 2ND LEFT ONTO OSBORN RD 587 M. ENTER ROUNDABOUT OSBORN RD 1.6 KM. TAKE THE 1ST LEFT ONTO OSBORN RD 1.6 KM. TURN LEFT ONTO KANGELA ST 2.0 KM. TURN LEFT ONTO CLARKE ST 2.8 KM. ESHOWE HOSPITAL TURN AROUND 2.8 KM. PERFORM A U-TURN BACK ONTO CLARKE ST 2.8 KM. TURN RIGHT ONTO KANGELA ST 2.9 KM. ESHOWE HOSPITAL (\$28.88877 E31.46598) 3.0 KM. TURN LEFT ONTO INKOSI NDWANDWE RD 5.6 KM. UMBAMBISWANO HIGH 6.1 KM. GET ON INKOSI NDWANDWE RD AND DRIVE NORTHEAST 6.1 KM. TURN RIGHT ONTO NDLEA ST 6.3 KM. TURN LEFT ONTO NKANYEZI ST 6.8 KM. GCWALULWLAZI HIGH 7.0 KM. GET ON NKANYEZI ST AND DRIVE EAST 7.0 KM. TURN LEFT ONTO ROAD 7.1 KM. ZWELITHINI HIGH 7.4 KM. TURN RIGHT ONTO BEREA 7.4 KM. KING DINIZULU LOCATION (\$28.89177 E31.49227) 8.8 KM. 105.5 KING DINIZULU LOCATION TO ESHOWE RANK END VIA HOSPITAL 6.8 KM

KING DINIZULU LOCATION (\$28.89177 E31.49227). GET ON INKOSI NDWANDWE RD AND DRIVE NORTHEAST. UMBAMBISWANO HIGH 458 M. GET ON INKOSI NDWANDWE RD AND DRIVE NORTHEAST 458 M. TURN RIGHT ONTO NDLEA ST 637 M. TURN LEFT ONTO NKANYEZI ST 1.1 KM. GCWALULWLAZI HIGH 1.3 KM. GET ON NKANYEZI ST AND DRIVE EAST 1.3 KM. TURN LEFT ONTO ROAD 1.5 KM. ZWELITHINI HIGH 1.8 KM. TURN RIGHT ONTO BEREA 1.8 KM. TURN LEFT ONTO OSBORN RD 5.1 KM. ENTER ROUNDABOUT OSBORN RD 5.5 KM. TAKE THE 3RD LEFT ONTO OSBORN RD 5.5 KM. TURN RIGHT ONTO ROAD 6.3 KM. ESHOWE RANK ENTRANCE 6.3 KM. GET ON ROAD AND DRIVE NORTHWEST 6.3 KM. ESHOWE RANK END (\$28.89723 E31.46279) 6.8 KM.

105.6 KING DINIZULU LOCATION TO ESHOWE RANK END VIA HOSPITAL 5.3 KM

KING DINIZULU LOCATION (S28.89177 E31.49227). GET ON KANGELA ST AND DRIVE WEST. ESHOWE HOSPITAL (S28.88877 E31.46598) 2.7 KM. TURN LEFT ONTO CLARKE ST 2.8 KM. ESHOWE HOSPITAL TURN AROUND 2.8 KM. PERFORM A U-TURN BACK ONTO CLARKE ST 2.8 KM. TURN RIGHT ONTO KANGELA ST 2.9 KM. TURN RIGHT ONTO OSBORN RD 3.7 KM. ENTER ROUNDABOUT OSBORN RD 4.0 KM. TAKE THE 3RD LEFT ONTO OSBORN RD 4.1 KM. TURN RIGHT ONTO ROAD 4.8 KM. ESHOWE RANK ENTRANCE 4.9 KM. GET ON ROAD AND DRIVE NORTHWEST 4.9 KM. ESHOWE RANK END (S28.89723 E31.46279) 5.3 KM.

105.7 KING DINIZULU LOCATION TO ESHOWE RANK END VIA HOSPITAL 8.5 KM KING DINIZULU LOCATION (\$28.89177 E31.49227). GET ON INKOSI NDWANDWE RD AND DRIVE NORTHEAST. UMBAMBISWANO HIGH 458 M. GET ON INKOSI NDWANDWE RD AND DRIVE NORTHEAST 458 M. TURN RIGHT ONTO NDLEA ST 637 M. TURN LEFT ONTO NKANYEZI ST 1.1 KM. GCWALULWLAZI HIGH 1.3 KM. GET ON NKANYEZI ST AND DRIVE EAST 1.3 KM. TURN LEFT ONTO ROAD 1.5 KM. ZWELITHINI HIGH 1.8 KM. TURN RIGHT ONTO BEREA 1.8 KM. ESHOWE HOSPITAL (\$28.88877 E31.46598) 5.9 KM. TURN LEFT ONTO CLARKE ST 5.9 KM. ESHOWE HOSPITAL TURN AROUND 6.0 KM. PERFORM A U-TURN BACK ONTO CLARKE ST 6.0 KM. TURN RIGHT ONTO KANGELA ST 6.0 KM. TURN RIGHT ONTO OSBORN RD 6.9 KM. ENTER ROUNDABOUT OSBORN RD 7.2 KM. TAKE THE 3RD LEFT ONTO OSBORN RD 7.2 KM. TURN RIGHT ONTO ROAD 8.0 KM. ESHOWE RANK ENTRANCE 8.0 KM. GET ON ROAD AND DRIVE NORTHWEST 8.0 KM. ESHOWE RANK ENTRANCE 8.1.46279) 8.5 KM.

105.8 KING DINIZULU LOCATION TO ESHOWE HOSPITAL 2.7 KM

KING DINIZULU LOCATION (S28.89177 E31.49227). GET ON KANGELA ST AND DRIVE WEST. ESHOWE HOSPITAL (S28.88877 E31.46598) 2.7 KM.

105.9 ESHOWE HOSPITAL TO KING DINIZULU LOCATION 6.1 KM

ESHOWE HOSPITAL (S28.88877 E31.46598). GET ON KANGELA ST AND DRIVE WEST. TURN LEFT ONTO CLARKE ST 78 M. ESHOWE HOSPITAL TURN AROUND 131 M. PERFORM A U-TURN BACK ONTO CLARKE



LGKZNG48-2019-

**REGION: ALL** 

ST 134 M. TURN RIGHT ONTO KANGELA ST 184 M. TURN LEFT ONTO INKOSI NDWANDWE RD 2.9 KM. UMBAMBISWANO HIGH 3.4 KM. GET ON INKOSI NDWANDWE RD AND DRIVE NORTHEAST 3.4 KM. TURN RIGHT ONTO NDLEA ST 3.6 KM. TURN LEFT ONTO NKANYEZI ST 4.1 KM. GCWALULWLAZI HIGH 4.3 KM. GET ON NKANYEZI ST AND DRIVE EAST 4.3 KM. TURN LEFT ONTO ROAD 4.4 KM. ZWELITHINI HIGH 4.7 KM. TURN RIGHT ONTO BEREA 4.7 KM. KING DINIZULU LOCATION (S28.89177 E31.49227) 6.1 KM. 106 ESHOWE RANK START TO KING DINIZULU LOCATION 3.9 KM

ESHOWE RANK START (S28.89711 E31.46254). GET ON ROAD AND DRIVE SOUTH. ESHOWE RANK EXIT 321 M. TURN LEFT ONTO MAIN ST 325 M. ENTER ROUNDABOUT 566 M. TAKE THE 2ND LEFT ONTO OSBORN RD 587 M. ENTER ROUNDABOUT OSBORN RD 1.6 KM. TAKE THE 1ST LEFT ONTO OSBORN RD 1.6 KM. TURN RIGHT ONTO KANGELA ST 2.0 KM. KING DINIZULU LOCATION (S28.89177 E31.49227) 3.9 KM

107 NOZANDLA TO ESHOWE RANK END VIA MPUMAZI 19.7 KM

NOZANDLA (S28.91476 E31.60509). GET ON UNPAVED ROAD AND DRIVE NORTHEAST. TURN LEFT ONTO UNPAVED ROAD 1.2 KM. MPUMAZI PRIMARY 5.6 KM. TURN LEFT ONTO UNPAVED ROAD 6.8 KM. THAWINI AND UNPAVED ROAD 11.3 KM. KEEP RIGHT ONTO ROAD 12.6 KM. TURN LEFT ONTO OSBORN RD 18.1 KM. ENTER ROUNDABOUT OSBORN RD 18.4 KM. TAKE THE 3RD LEFT ONTO OSBORN RD 18.5 KM. TURN RIGHT ONTO ROAD 19.3 KM. ESHOWE RANK ENTRANCE 19.3 KM. GET ON ROAD AND DRIVE NORTHWEST 19.3 KM. ESHOWE RANK END (S28.89723 E31.46279) 19.7 KM.

107.1 ESHOWE RANK START TO NOZANDLA VIA MPUMAZI 20.1 KM

ESHOWE RANK START (\$28.89711 E31.46254). GET ON ROAD AND DRIVE SOUTH. ESHOWE RANK EXIT 321 M. TURN LEFT ONTO MAIN ST 325 M. ENTER ROUNDABOUT 566 M. TAKE THE 2ND LEFT ONTO OSBORN RD 587 M. ENTER ROUNDABOUT OSBORN RD 1.6 KM. TAKE THE 1ST LEFT ONTO OSBORN RD 1.6 KM. TURN RIGHT ONTO KANGELA ST 2.0 KM. TURN LEFT ONTO KANGELA ST 4.8 KM. BEAR RIGHT ONTO ROAD 5.7 KM. BEAR RIGHT ONTO ROAD 6.0 KM. KEEP RIGHT ONTO ROAD 8.2 KM. KEEP RIGHT ONTO THAWINI 8.6 KM. UNPAVED ROAD 9.0 KM. GET ON UNPAVED ROAD AND DRIVE EAST 9.0 KM. TURN LEFT ONTO ALLEY 11.8 KM. MPUMAZI PRIMARY 14.5 KM. TURN RIGHT ONTO UNPAVED ROAD 18.8 KM. NOZANDLA (\$28.91476 E31.60509) 20.1 KM.

110 ESHOWE RANK START TO AMATIKULU PRIMARY 35.6 KM

ESHOWE RANK START (\$28.89711 E31.46254). GET ON ROAD AND DRIVE SOUTH. ESHOWE RANK EXIT 321 M. TURN LEFT ONTO MAIN ST 325 M. ENTER ROUNDABOUT 566 M. TAKE THE 2ND LEFT ONTO OSBORN RD 587 M. ENTER ROUNDABOUT OSBORN RD 1.6 KM. TAKE THE 1ST LEFT ONTO OSBORN RD 1.6 KM. TURN RIGHT ONTO KANGELA ST 2.0 KM. GET ON KANGELA ST AND DRIVE EAST 2.7 KM. TURN RIGHT ONTO R66 2.7 KM. TURN RIGHT ONTO D134 23.2 KM. TURN LEFT ONTO KUDU RD 23.5 KM TURN RIGHT ONTO ROAD 24.2 KM. TURN LEFT ONTO MCCULLUM ST 24.5 KM. TURN RIGHT ONTO CHEESEMAN RD 25.0 KM. TURN RIGHT ONTO MAIN ST 25.2 KM. TURN LEFT ONTO COMMERCIAL RD 25.3 KM. TURN RIGHT ONTO COMMERICAL RD 25.5 KM. TURN RIGHT ONTO MCCULLUM ST 26.0 KM. GET ON MCCULLUM ST AND DRIVE NORTH 26.1 KM. TURN RIGHT ONTO MAIN ST 26.2 KM. GINGINDLOVU RANK (\$29.03043 E31.58266) 26.6 KM. GET ON MAIN ST AND DRIVE EAST 26.6 KM. TURN RIGHT ONTO R102 27.3 KM. TURN RIGHT ONTO [UNPAVED/GRAVEL] 29.0 KM. TURN RIGHT ONTO ROAD 35.1 KM. AMATIKULU PRIMARY (\$29.04773 E31.52573) 35.6 KM.

110.1 AMATIKULU PRIMARY TO ESHOWE RANK END 35.3 KM

AMATIKULU PRIMARY (\$29.04773 E31.52573). GET ON ROAD AND DRIVE SOUTHEAST. TURN LEFT ONTO [UNPAVED/GRAVEL] 527 M. TURN LEFT ONTO R102 6.6 KM. TURN LEFT ONTO MCCULLUM ST 8.3 KM. GINGINDLOVU RANK (\$29.03043 E31.58266) 9.1 KM. GET ON MAIN ST AND DRIVE WEST 9.1 KM. TURN LEFT ONTO MCCULLUM ST 9.4 KM. GET ON MCCULLUM ST AND DRIVE SOUTH 9.5 KM. TURN LEFT ONTO LAMB ST 9.6 KM. TURN LEFT ONTO COMMERICAL RD 10.1 KM. TURN RIGHT ONTO MAIN ST 10.3 KM. TURN LEFT ONTO CHEESEMAN RD 10.5 KM. TURN RIGHT ONTO KUDU RD 11.1 KM. TURN LEFT ONTO NAIKERVIULC 11.4 KM. TURN RIGHT ONTO D134 12.2 KM. TURN LEFT ONTO R66 12.4 KM. TURN LEFT ONTO KANGELA ST 33.0 KM. TURN LEFT ONTO OSBORN RD 33.7 KM. ENTER ROUNDABOUT OSBORN RD 34.0 KM. TAKE THE 3RD LEFT ONTO OSBORN RD 34.1 KM. TURN RIGHT ONTO ROAD 34.9 KM. GET ON ROAD AND DRIVE NORTHWEST 34.9 KM. ESHOWE RANK ENTRANCE 34.9 KM. GET ON ROAD AND DRIVE NORTHWEST 34.9 KM. ESHOWE RANK ENTRANCE 34.9 KM. GET ON ROAD AND DRIVE NORTHWEST 34.9 KM. ESHOWE RANK END (\$28.89723 E31.46279) 35.3 KM. 110.2 AMATIKULU PRIMARY TO GINGINDLOVU RANK 10.1 KM

AMATIKULU PRIMARY (S29.04773 E31.52573). GET ON ROAD AND DRIVE SOUTHEAST. TURN LEFT ONTO [UNPAVED/GRAVEL] 527 M. TURN LEFT ONTO R102 6.6 KM. TURN LEFT ONTO MCCULLUM ST 8.3 KM. TURN LEFT ONTO COMMERICAL RD 8.8 KM. TURN RIGHT ONTO COMMERICAL RD 9.0 KM. TURN RIGHT ONTO MCCULLUM ST 9.5 KM. GET ON MCCULLUM ST AND DRIVE NORTH 9.6 KM. TURN RIGHT ONTO MAIN ST 9.8 KM. GINGINDLOVU RANK (S29.03043 E31.58266) 10.1 KM.

110.3 GINGINDLOVU RANK TO AMATIKULU PRIMARY 9.1 KM

GINGINDLOVU RANK (S29.03043 E31.58266). GET ON MAIN ST AND DRIVE EAST. TURN RIGHT ONTO R102 716 M. TURN RIGHT ONTO [UNPAVED/GRAVEL] 2.4 KM. TURN RIGHT ONTO ROAD 8.5 KM. AMATIKULU PRIMARY (S29.04773 E31.52573) 9.1 KM.

113 ESHOWE RANK START TO MAKHILIMBA 23.3 KM

ESHOWE RANK START (S28.89711 E31.46254). GET ON ROAD AND DRIVE SOUTH. ESHOWE RANK EXIT



LGKZNG48-2019-MAR

**REGION: ALL** 

321 M. TURN LEFT ONTO MAIN ST 325 M. ENTER ROUNDABOUT ROUNDABOUT 566 M. TAKE THE 3RD LEFT ONTO JOHN ROSS HWY 618 M. TURN LEFT ONTO D884 14.6 KM. GET ON EMAHUBHU AND DRIVE NORTHEAST 14.7 KM. GET ON D884 AND DRIVE NORTH 16.3 KM. TURN RIGHT ONTO D884 16.9 KM. TURN LEFT ONTO UNPAVED ROAD 17.5 KM. UNPAVED ROAD AND MAQHULU 19.8 KM. TURN LEFT ONTO UNPAVED ROAD 19.8 KM. MAKHILIMBA (S28.91850 E31.57320) 23.3 KM.

113.1 MAKHILIMBA TO ESHOWE RANK END 23.4 KM

MAKHILIMBA (S28.91850 E31.57320). GET ON UNPAVED ROAD AND DRIVE EAST. GET ON UNPAVED ROAD AND DRIVE SOUTHEAST 3.5 KM. TURN RIGHT ONTO MAQHULU 3.5 KM. TURN RIGHT ONTO HEMFANE 5.8 KM. GET ON D884 AND DRIVE SOUTHWEST 7.3 KM. TURN RIGHT ONTO R66 8.6 KM. KEEP LEFT ONTO JOHN ROSS HWY 19.7 KM. ENTER ROUNDABOUT ROUNDABOUT 22.7 KM. TAKE THE 3RD LEFT ONTO OSBORN RD 22.7 KM. TURN LEFT ONTO ROAD 22.9 KM. ESHOWE RANK ENTRANCE 22.9 KM. GET ON ROAD AND DRIVE NORTHWEST 22.9 KM. ESHOWE RANK END (S28.89723 E31.46279) 23.4 KM. 113.2 MAKHILIMBA TO ESHOWE RANK END VIA HOSPITAL 26.3 KM

MAKHILIMBA (\$28.91850 E31.57320). GET ON UNPAVED ROAD AND DRIVE EAST. TURN RIGHT ONTO MAQHULU 3.5 KM. UNPAVED ROAD3 4.3 KM. GET ON UNPAVED ROAD AND DRIVE SOUTHWEST 4.3 KM. TURN RIGHT ONTO HEMFANE 5.8 KM. GET ON D884 AND DRIVE SOUTH 7.0 KM. TURN RIGHT ONTO R66 8.6 KM. TURN LEFT ONTO KANGELA ST 22.2 KM. ESHOWE HOSPITAL (\$28.88877 E31.46598) 23.6 KM. TURN LEFT ONTO CLARKE ST 23.7 KM. ESHOWE HOSPITAL TURN AROUND 23.8 KM. PERFORM A UTURN BACK ONTO CLARKE ST 23.8 KM. TURN RIGHT ONTO KANGELA ST 23.8 KM. TURN RIGHT ONTO OSBORN RD 24.6 KM. ENTER ROUNDABOUT OSBORN RD 25.0 KM. TAKE THE 3RD LEFT ONTO OSBORN RD 25.0 KM. TURN RIGHT ONTO ROAD AND DRIVE NORTHWEST 25.8 KM. ESHOWE RANK END (\$28.89723 E31.46279) 26.3 KM.

113.3 ESHOWE RANK START TO MAKHILIMBA VIA HOSPITAL 26.6 KM

ESHOWE RANK START (\$28.89711 E31.46254). GET ON ROAD AND DRIVE SOUTH. ESHOWE RANK EXIT 321 M. TURN LEFT ONTO MAIN ST 325 M. ENTER ROUNDABOUT ROUNDABOUT 566 M. TAKE THE 2ND LEFT ONTO OSBORN RD 587 M. ENTER ROUNDABOUT OSBORN RD 1.6 KM. TAKE THE 1ST LEFT ONTO OSBORN RD 1.6 KM. TURN LEFT ONTO KANGELA ST 2.0 KM. TURN LEFT ONTO CLARKE ST 2.8 KM. ESHOWE HOSPITAL TURN AROUND. 2.8 KM. PERFORM A U-TURN BACK ONTO CLARKE ST 2.8 KM. TURN RIGHT ONTO KANGELA ST 2.9 KM. ESHOWE HOSPITAL (\$28.88877 E31.46598) 3.0 KM. TURN RIGHT ONTO R66 4.4 KM. TURN LEFT ONTO D884 18.0 KM. TURN RIGHT ONTO D884 20.2 KM. TURN LEFT ONTO UNPAVED ROAD 20.8 KM. UNPAVED ROAD 32.3 KM. GET ON UNPAVED ROAD AND DRIVE NORTHEAST 22.3 KM. TURN LEFT ONTO UNPAVED ROAD (MFIHLO PRIMARY) TO ESHOWE RANK END 9.2 KM

KWA-KHOZA / NGOGO (MFIÌLO PRIMARY) (S28.94646 E31.44384). GET ON MABHUDLE AND DRIVE NORTH. TURN LEFT ONTO RESIDENCY RD 7.2 KM. TURN LEFT ONTO WINDHAM RD 7.4 KM. TURN RIGHT ONTO MAIN ST 7.5 KM. TURN RIGHT ONTO MAIN ST 8.0 KM. ENTER ROUNDABOUT ROUNDABOUT 8.5 KM. TAKE THE 2ND LEFT ONTO OSBORN RD 8.5 KM. TURN LEFT ONTO ROAD 8.7 KM. ESHOWE RANK ENTRANCE 8.8 KM. GET ON ROAD AND DRIVE NORTHWEST 8.8 KM. ESHOWE RANK END (S28.89723 E31.46279) 9.2 KM.

114.1 ESHOWE RANK START TO KWA-KHOZA / NGOGO (MFIHLO PRIMARY) 8.6 KM ESHOWE RANK START (S28.89711 E31.46254). GET ON ROAD AND DRIVE SOUTH. ESHOWE RANK EXIT 321 M. TURN RIGHT ONTO MAIN ST 325 M. TURN LEFT ONTO MAIN ST 555 M. TURN LEFT ONTO WINDHAM RD 1.1 KM. TURN RIGHT ONTO RESIDENCY RD 1.2 KM. TURN RIGHT ONTO RESIDENCY ST 1.4 KM. KWA-KHOZA / NGOGO (MFIHLO PRIMARY) (S28.94646 E31.44384) 8.6 KM.

114.2 KWA-KHOZA / NGOGO (MFIHLO PRIMARÝ) TO ESHOWE RANK ÉND VIA HOSPITAL 13.3 KM KWA-KHOZA / NGOGO (MFIHLO PRIMARY) (\$28.94646 E31.44384). GET ON MABHUDLE AND DRIVE NORTH. TURN LEFT ONTO RESIDENCY RD 7.2 KM. TURN LEFT ONTO WINDHAM RD 7.4 KM. TURN RIGHT ONTO MAIN ST 7.5 KM. TURN RIGHT ONTO MAIN ST 8.0 KM. ENTER ROUNDABOUT 8.5 KM. TAKE THE 2ND LEFT ONTO OSBORN RD 8.5 KM. ENTER ROUNDABOUT OSBORN RD 9.5 KM. TAKE THE 1ST LEFT ONTO OSBORN RD 9.5 KM. TURN LEFT ONTO KANGELA ST 9.9 KM. ESHOWE HOSPITAL (\$28.88877 E31.46598) 10.6 KM. TURN LEFT ONTO KANGELA ST 10.6 KM. TURN LEFT ONTO CLARKE ST 10.7 KM. ESHOWE HOSPITAL TURN AROUND 10.8 KM. PERFORM A U-TURN BACK ONTO CLARKE ST 10.8 KM. TURN RIGHT ONTO KANGELA ST 10.8 KM. TURN RIGHT ONTO CHARKE ST 10.8 KM. TURN RIGHT ONTO OSBORN RD 11.6 KM. ENTER ROUNDABOUT OSBORN RD 12.0 KM. TAKE THE 3RD LEFT ONTO OSBORN RD 12.0 KM. TURN RIGHT ONTO ROAD 12.8 KM. ESHOWE RANK ENTRANCE 12.8 KM. GET ON ROAD AND DRIVE NORTHWEST 12.8 KM. ESHOWE RANK END (\$28.89723 E31.46279) 13.3 KM.

201 GINGINDLOVU RANK TO DOKODWENI (TUŔN DUTY 204 AND 209) 18.4 KM GINGINDLOVU RANK (\$29.03043 E31.58266). GET ON MAIN ST AND DRIVE EAST. TURN RIGHT ONTO R102 716 M. TURN LEFT ONTO [UNPAVED/GRAVEL] 2.4 KM. UNPAVED ROAD8 3.0 KM. GET ON UNPAVED ROAD AND DRIVE SOUTHEAST 3.0 KM. TURN RIGHT ONTO UNPAVED ROAD 6.1 KM. GET ON UNPAVED ROAD AND DRIVE SOUTHWEST 10.9 KM. UNPAVED ROAD14 13.1 KM. GET ON UNPAVED ROAD AND DRIVE EAST 13.1 KM. ROUTE DUTY 204 AND 209 16.2 KM. GET ON UNPAVED ROAD AND DRIVE NORTH 16.2 KM. TURN RIGHT ONTO [UNPAVED/GRAVEL] 17.0 KM. DOKODWENI (TURN DUTY 204 AND 209) (\$29.06866 E31.63230) 18.4 KM.



LGKZNG48-2019-MAR

**REGION: ALL** 

201.1 DOKODWENI (TURN DUTY 204 AND 209) TO GINGINDLOVU RANK 19.4 KM DOKODWENI (TURN DUTY 204 AND 209) (S29.06866 E31.63230). GET ON [UNPAVED/GRAVEL] AND DRIVE SOUTHWEST. TURN LEFT ONTO UNPAVED ROAD 1.4 KM. ROUTE DUTY 204 AND 209 2.2 KM. GET ON UNPAVED ROAD AND DRIVE SOUTH 2.2 KM. UNPAVED ROAD15 5.6 KM. GET ON UNPAVED ROAD AND DRIVE NORTH 5.6 KM. GET ON UNPAVED ROAD AND DRIVE NORTH 5.6 KM. GET ON UNPAVED ROAD AND DRIVE NORTH 9.8 KM. TURN LEFT ONTO UNPAVED ROAD 12.3 KM. UNPAVED ROAD16 15.6 KM. TURN RIGHT ONTO R102 16.0 KM. TURN LEFT ONTO MCCULLUM ST 17.7 KM. TURN LEFT ONTO COMMERICAL RD 18.2 KM. TURN RIGHT ONTO COMMERICAL RD 18.2 KM. TURN RIGHT ONTO MCCULLUM ST 18.9 KM. GET ON MCCULLUM ST AND DRIVE NORTH 19.0 KM. TURN RIGHT ONTO MAIN ST 19.1 KM. GINGINDLOVU RANK (S29.03043 E31.58266) 19.4 KM. 202 DOKODWENI (TURN DUTY 202) TO MANDENI 33.8 KM

DOKODWENI (TURN DUTY 202) (S29.07179 E31.64292). GET ON [UNPAVED/GRAVEL] AND DRIVE NORTHWEST. TURN LEFT ONTO [UNPAVED/GRAVEL] 837 M. TURN LEFT ONTO UNPAVED ROAD 3.9 KM. ROUTE DUTY 202 4.0 KM. GET ON UNPAVED ROAD AND DRIVE SOUTH 4.0 KM. TURN LEFT ONTO UNPAVED ROAD 4.4 KM. GET ON UNPAVED ROAD AND DRIVE NORTH 7.8 KM. TURN LEFT ONTO UNPAVED ROAD 10.3 KM. TURN RIGHT ONTO BLUE ST 33.6 KM. MANDENI (S29.10607 E31.41741) 33.8 KM

202.1 DOKODWENI (TURN DUTY 204 AND 209) TO MANDENI 35.8 KM

DOKODWENI (TURN DUTY 204 AND 209) (S29.06866 E31.63230). GET ON [UNPAVED/GRAVEL] AND DRIVE SOUTHWEST. TURN LEFT ONTO UNPAVED ROAD 1.4 KM. ROUTE DUTY 204 AND 209 2.2 KM. GET ON UNPAVED ROAD AND DRIVE SOUTH 2.2 KM. UNPAVED ROAD14 5.3 KM. GET ON UNPAVED ROAD AND DRIVE WEST 5.3 KM. GET ON UNPAVED ROAD AND DRIVE WEST 5.3 KM. GET ON UNPAVED ROAD AND DRIVE NORTH 9.8 KM. TURN LEFT ONTO UNPAVED ROAD 12.3 KM. TURN RIGHT ONTO BLUE ST 35.6 KM. MANDENI (S29.10607 E31.41741) 35.8 KM. 203 MANDENI TO DOKODWENI (TURN DUTY 204 AND 209) 35.8 KM

MANDENI (\$29.10607 E31.41741). GET ON BLUE ST AND DRIVE SOUTHEAST. TURN LEFT ONTO WHITE ST 150 M. TURN RIGHT ONTO UNPAVED ROAD 23.5 KM. GET ON UNPAVED ROAD AND DRIVE SOUTHWEST 28.3 KM. UNPAVED ROAD14 30.5 KM. GET ON UNPAVED ROAD AND DRIVE EAST 30.5 KM. ROUTE DUTY 204 AND 209 33.6 KM. GET ON UNPAVED ROAD AND DRIVE NORTH 33.6 KM. TURN RIGHT ONTO [UNPAVED/GRAVEL] 34.4 KM. DOKODWENI (TURN DUTY 204 AND 209) (\$29.06866 E31.63230) 35.8

203.1 MANDENI TO DOKODWENI (TURN DUTY 202) 33.8 KM

MANDENI (S29.10607 E31.41741). ĞET ON BLUE SŤ AND DRIVE SOUTHEAST. TURN LEFT ONTO WHITE ST 150 M. TURN RIGHT ONTO UNPAVED ROAD 23.5 KM. GET ON UNPAVED ROAD AND DRIVE NORTHEAST 28.3 KM. ROUTE DUTY 202 29.8 KM. GET ON UNPAVED ROAD AND DRIVE NORTH 29.8 KM. TURN RIGHT ONTO R66 29.9 KM. TURN RIGHT ONTO [UNPAVED/GRAVEL] 32.9 KM. DOKODWENI (TURN DUTY 202) (S29.07179 E31.64292) 33.8 KM.

205 MPONDOZI (CATHERINE BOOTH) TO MANDENI 30.0 KM

MPONDOZI (CATHERINE BOOTH) \$28.96629 E31.48563). GET ON UNPAVED ROAD AND DRIVE WEST. TURN RIGHT ONTO UNPAVED ROAD 22 M. TURN LEFT ONTO [UNPAVED/GRAVEL] 37 M. TURN RIGHT ONTO [UNPAVED/GRAVEL] 5.0 KM. [UNPAVED/GRAVEL] 6.3 KM. GET ON [UNPAVED/GRAVEL] AND DRIVE SOUTH 6.3 KM. TURN RIGHT ONTO [UNPAVED/GRAVEL] 12.6 KM. TURN RIGHT ONTO [UNPAVED/GRAVEL] 15.3 KM. TURN RIGHT ONTO BLUE ST 29.9 KM. MANDENI (\$29.10607 E31.41741) 30.0 KM.

205.1 MANDENI TO MPONDOZI (CATHERINE BOOTH) 30.3 KM

MANDENI (\$29.10607 E31.41741). GET ON BLUE ST ÁND DRIVE SOUTHEAST. TURN LEFT ONTO WHITE ST 150 M. TURN LEFT ONTO [UNPAVED/GRAVEL] 14.7 KM. TURN LEFT ONTO [UNPAVED/GRAVEL] 17.5 KM. [UNPAVED/GRAVEL] 23.7 KM. GET ON [UNPAVED/GRAVEL] AND DRIVE NORTH 23.7 KM. TURN LEFT ONTO [UNPAVED/GRAVEL] 25.1 KM. TURN RIGHT ONTO UNPAVED ROAD 25.9 KM. GET ON UNPAVED ROAD AND DRIVE WEST 26.1 KM. TURN RIGHT ONTO [UNPAVED/GRAVEL] 26.2 KM. TURN RIGHT ONTO UNPAVED ROAD 30.3 KM. TURN LEFT ONTO UNPAVED ROAD 30.3 KM. TURN LEFT ONTO UNPAVED ROAD 30.3 KM. MPONDOZI (CATHERINE BOOTH) \$28.96629 E31.48563) 30.3 KM.

206 MANDENI TO KHANYILE STORE 39.8 KM

MANDENI (S29.10607 E31.41741). GET ON BLUE ST AND DRIVE SOUTHEAST. TURN LEFT ONTO WHITE ST 150 M. TURN LEFT ONTO R102 19.8 KM. TURN LEFT ONTO MCCULLUM ST 21.5 KM. TURN LEFT ONTO COMMERICAL RD 22.0 KM. TURN RIGHT ONTO COMMERICAL RD 22.2 KM. TURN RIGHT ONTO MCCULLUM ST 22.7 KM. GET ON MCCULLUM ST AND DRIVE NORTH 22.8 KM. TURN RIGHT ONTO MAIN ST 22.9 KM. TURN LEFT ONTO R102 24.0 KM. TURN LEFT ONTO R102 24.1 KM. TURN RIGHT ONTO R102 25.2 KM. GET ON R102 AND DRIVE NORTHEAST 34.7 KM. TURN LEFT ONTO ROAD 34.8 KM. GET ON ROAD AND DRIVE NORTHWEST 34.8 KM. TURN LEFT ONTO [UNPAVED/GRAVEL] 34.8 KM. UNPAVED ROAD9 36.8 KM. GET ON UNPAVED ROAD AND DRIVE NORTH 36.8 KM. KHANYILE STORE (S28.92704 E31.64299) 39.8 KM.

MANDENI (S29.10607 E31.41741). GET ON BLUE ST AND DRIVE SOUTHEAST. TURN LEFT ONTO WHITE ST 150 M. TURN LEFT ONTO R102 19.8 KM. TURN LEFT ONTO MCCULLUM ST 21.5 KM. TURN LEFT ONTO COMMERICAL RD 22.0 KM. TURN RIGHT ONTO COMMERICAL RD 22.2 KM. TURN RIGHT ONTO



LGKZNG48-2019-MAR

**REGION: ALL** 

MCCULLUM ST 22.7 KM. GET ON MCCULLUM ST AND DRIVE NORTH 22.8 KM. TURN RIGHT ONTO MAIN ST 22.9 KM. GINGINDLOVU RANK (S29.03043 E31.58266) 23.3 KM.

210.1 OBANJENI TO GINGINDLOVÚ RANK 24.7 KM

OBANJENI (\$28.93130 E31.68591). GET ON D1659 AND DRIVE WEST. PRINCE ZITHUME HIGH SCHOOL 1.2 KM. TURN RIGHT ONTO D1659 3.7 KM. GET ON D1659 AND DRIVE WEST 3.9 KM. D1659 AND UNPAVED ROAD1 4.0 KM. GET ON D1659 AND DRIVE SOUTHEAST 4.8 KM. TURN RIGHT ONTO R102 5.0 KM. GET ON R102 AND DRIVE SOUTHWEST 5.2 KM. TURN RIGHT ONTO ROAD 6.6 KM. TURN LEFT ONTO [UNPAVED/GRAVEL] 6.6 KM. TURN LEFT ONTO UNPAVED ROAD 8.2 KM. UNPAVED ROAD17 12.4 KM. GET ON UNPAVED ROAD AND DRIVE SOUTH 12.4 KM. TURN RIGHT ONTO D1654 12.5 KM. GET ON D1656 AND DRIVE WEST 17.3 KM. TURN LEFT ONTO UNPAVED ROAD 17.4 KM. TURN RIGHT ONTO D134 21.3 KM. TURN LEFT ONTO KUDU RD 21.6 KM. TURN RIGHT ONTO ROAD 22.3 KM. TURN LEFT ONTO MCCULLUM ST 22.6 KM. TURN RIGHT ONTO CHEESEMAN RD 23.0 KM. TURN RIGHT ONTO MAIN ST 23.3 KM. TURN LEFT ONTO COMMERICAL RD 23.4 KM. TURN RIGHT ONTO COMMERICAL RD 23.6 KM. TURN RIGHT ONTO MCCULLUM ST 24.1 KM. GET ON MCCULLUM ST AND DRIVE NORTH 24.2 KM. TURN RIGHT ONTO MAIN ST 24.3 KM. GINGINDLOVU RANK (\$29.03043 E31.58266) 24.7 KM.

210.2 GINGINDLOVU RANK TO OBANJENI 23.2 KM

GINGINDLOVU RANK (\$29.03043 E31.58266). GET ON MAIN ST AND DRIVE EAST. TURN LEFT ONTO CHEESEMAN RD 363 M. TURN LEFT ONTO MCCULLUM ST 587 M. TURN RIGHT ONTO KUDU RD 1.0 KM. ROAD AND OFFER ST AND KUDU RD 1.1 KM. TURN LEFT ONTO NAIKERVIULC 1.3 KM. TURN RIGHT ONTO D134 2.1 KM. TURN LEFT ONTO R66 2.3 KM. KEEP RIGHT ONTO UNPAVED ROAD 5.9 KM. TURN RIGHT ONTO D1656 6.3 KM. GET ON D1656 AND DRIVE EAST 7.4 KM. KEEP LEFT ONTO D1654 8.1 KM. UNPAVED ROAD AND D1654 11.1 KM. TURN LEFT ONTO UNPAVED ROAD 11.1 KM. TURN RIGHT ONTO UNPAVED ROAD 11.4 KM. TURN LEFT ONTO UNPAVED ROAD 17.0 KM. TURN LEFT ONTO UNPAVED ROAD 17.5 KM. TURN LEFT ONTO R102 17.5 KM. GET ON R102 AND DRIVE NORTHEAST 17.8 KM. TURN LEFT ONTO D1659 18.6 KM. KEEP RIGHT ONTO UNPAVED ROAD 18.9 KM. PRINCE ZITHUME HIGH SCHOOL 22.0 KM. OBANJENI (\$28.93130 E31.68591) 23.2 KM.

210.3 GINGINDLOVU RANK TO MANDENI 22.2 KM

GINGINDLOVU RANK (S29.03043 E31.58266). GET ON MAIN ST AND DRIVE EAST. TURN RIGHT ONTO R102 716 M. TURN RIGHT ONTO [UNPAVED/GRAVEL] 2.4 KM. TURN RIGHT ONTO BLUE ST 22.1 KM. MANDENI (S29.10607 E31.41741) 22.2 KM.

210.4 OBANJENI TO GINGINDLOVU RANK 17.9 KM

OBANJENI (\$28.93130 E31.68591). GET ON ROAD AND DRIVE SOUTHEAST. TURN RIGHT ONTO R102 1.9 KM. GET ON R102 AND DRIVE SOUTHWEST 2.2 KM. TURN LEFT ONTO R102 15.0 KM. TURN RIGHT ONTO R102 16.0 KM. TURN RIGHT ONTO MCCULLUM ST 16.2 KM. TURN LEFT ONTO COMMERICAL RD 16.7 KM. TURN RIGHT ONTO COMMERICAL RD 16.8 KM. TURN RIGHT ONTO MCCULLUM ST 17.4 KM. GET ON MCCULLUM ST AND DRIVE NORTH 17.5 KM. TURN RIGHT ONTO MAIN ST 17.6 KM. GINGINDLOVU RANK (\$29.03043 E31.58266) 17.9 KM.

212.1 GINGINDLOVU RANK TO KHANYILE STORE 16.5 KM

GINGINDLOVU RANK (S29.03043 E31.58266). GET ON MAIN ST AND DRIVE EAST. TURN LEFT ONTO R102 716 M. TURN LEFT ONTO R102 862 M. TURN RIGHT ONTO R102 1.9 KM. GET ON R102 AND DRIVE NORTHEAST 11.5 KM. TURN LEFT ONTO ROAD 11.5 KM. TURN LEFT ONTO [UNPAVED/GRAVEL] 11.5 KM. UNPAVED ROAD12 13.1 KM. GET ON UNPAVED ROAD AND DRIVE NORTH 13.1 KM. KHANYILE STORE (S28.92704 E31.64299) 16.5 KM.

212.2 KHANYILE STOŔE TO GINGINDLOVU RANK 17.5 KM

KHANYILE STORE (\$28.92704 E31.64299). GET ON UNPAVED ROAD AND DRIVE SOUTH. UNPAVED ROAD10 2.5 KM. GET ON UNPAVED ROAD AND DRIVE SOUTH 2.5 KM. TURN RIGHT ONTO ROAD 5.0 KM. GET ON ROAD AND DRIVE SOUTHEAST 5.0 KM. TURN RIGHT ONTO R102 5.0 KM. GET ON R102 AND DRIVE SOUTHWEST 5.1 KM. TURN LEFT ONTO R102 14.6 KM. TURN RIGHT ONTO R102 15.6 KM. TURN RIGHT ONTO MCCULLUM ST 15.8 KM. TURN LEFT ONTO COMMERICAL RD 16.3 KM. TURN RIGHT ONTO COMMERICAL RD 16.4 KM. TURN RIGHT ONTO MCCULLUM ST 17.0 KM. GET ON MCCULLUM ST AND DRIVE NORTH 17.1 KM. TURN RIGHT ONTO MAIN ST 17.2 KM. GINGINDLOVU RANK (\$29.03043 E31.58266) 17.5 KM.

212.3 KHANYILE STORE TO MANDENI VIA GINGINDLOVU RANK 39.8 KM

KHANYILE STORE (\$28.92704 E31.64299). GET ON UNPAVED ROAD AND DRIVE SOUTH. UNPAVED ROAD11 3.0 KM. GET ON UNPAVED ROAD AND DRIVE SOUTH 3.0 KM. TURN RIGHT ONTO R102 5.0 KM. TURN LEFT ONTO R102 14.6 KM. TURN RIGHT ONTO R102 15.6 KM. TURN RIGHT ONTO MCCULLUM ST 15.8 KM. TURN LEFT ONTO COMMERICAL RD 16.3 KM. TURN RIGHT ONTO COMMERICAL RD 16.4 KM. TURN RIGHT ONTO MCCULLUM ST 17.0 KM. GET ON MCCULLUM ST AND DRIVE NORTH 17.1 KM. TURN RIGHT ONTO MAIN ST 17.2 KM. GINGINDLOVU RANK (\$29.03043 E31.58266) 17.5 KM. GET ON MAIN ST AND DRIVE EAST 17.5 KM. TURN RIGHT ONTO R102 18.2 KM. TURN RIGHT ONTO [UNPAVED/GRAVEL] 19.9 KM. TURN RIGHT ONTO BLUE ST 39.6 KM. MANDENI (\$29.10607 E31.41741) 39.8 KM. 212.4 MANDENI TO KHANYILE STORE 39.8 KM

MANDENI (S29.10607 E31.41741). GET ON BLUE ST AND DRIVE SOUTHEAST. TURN LEFT ONTO WHITE ST 150 M. TURN LEFT ONTO R102 19.8 KM. TURN LEFT ONTO MCCULLUM ST 21.5 KM. TURN LEFT ONTO



LGKZNG48-2019-MAR

**REGION: ALL** 

COMMERCIAL RD 22.0 KM. TURN RIGHT ONTO COMMERICAL RD 22.2 KM. TURN RIGHT ONTO MCCULLUM ST 22.7 KM. GET ON MCCULLUM ST AND DRIVE NORTH 22.8 KM. TURN RIGHT ONTO MAIN ST 22.9 KM. TURN LEFT ONTO R102 24.0 KM. TURN LEFT ONTO R102 24.1 KM. TURN RIGHT ONTO R102 25.2 KM. GET ON R102 AND DRIVE SOUTHWEST 34.7 KM. TURN RIGHT ONTO UNPAVED ROAD 34.8 KM. TURN LEFT ONTO [UNPAVED/GRAVEL] 34.9 KM. UNPAVED ROAD11 36.8 KM. GET ON UNPAVED ROAD AND DRIVE NORTH 36.8 KM. KHANYILE STORE (S28.92704 E31.64299) 39.8 KM. 214 MOYENI HIGH TO GINGINDLOVU RANK 12.6 KM

MOYENI HIGH (\$28.98027 E31.65312). GET ON UNPAVED ROAD AND DRIVE SOUTH. TURN RIGHT ONTO [UNPAVED/GRAVEL] 364 M. [UNPAVED/GRAVEL] 786 M. GET ON [UNPAVED/GRAVEL] AND DRIVE NORTHWEST 786 M. TURN LEFT ONTO R102 1.9 KM. TURN LEFT ONTO R102 9.7 KM. TURN RIGHT ONTO R102 10.7 KM. TURN RIGHT ONTO MCCULLUM ST 10.9 KM. TURN LEFT ONTO COMMERICAL RD 11.4 KM. TURN RIGHT ONTO COMMERCIAL RD 11.5 KM. TURN RIGHT ONTO MCCULLUM ST 12.1 KM. GET ON MCCULLUM ST AND DRIVE NORTH 12.2 KM. TURN RIGHT ONTO MAIN ST 12.3 KM. GINGINDLOVU RANK (\$29.03043 E31.58266) 12.6 KM.

214.1 GINGINDLOVU RANK TO MOYENI HIGH 27.2 KM

GINGINDLOVU RANK (S29.03043 E31.58266). GET ON MAIN ST AND DRIVE EAST. TURN LEFT ONTO R102 716 M. TURN LEFT ONTO R102 862 M. TURN RIGHT ONTO R102 1.9 KM. TURN LEFT ONTO D1659 13.1 KM. GET ON D1659 AND DRIVE NORTHWEST 13.3 KM. D1659 AND UNPAVED ROAD 13.8 KM. D1659 AND UNPAVED ROAD1 14.1 KM. TURN LEFT ONTO D1659 14.4 KM. PRINCE ZITHUME HIGH SCHOOL 16.9 KM. OBANJENI (S28.93130 E31.68591) 18.1 KM. TURN RIGHT ONTO ROAD 18.1 KM. TURN RIGHT ONTO R102 20.0 KM. GET ON R102 AND DRIVE SOUTHWEST 20.4 KM. GET ON R102 AND DRIVE SOUTHWEST 24.7 KM. TURN LEFT ONTO [UNPAVED/GRAVEL] 25.3 KM. KEEP RIGHT ONTO [UNPAVED/GRAVEL] 25.5 KM. [UNPAVED/GRAVEL] AND UNPAVED ROAD 25.7 KM. TURN LEFT ONTO UNPAVED ROAD 26.8 KM. TURN LEFT ONTO UNPAVED ROAD 27.0 KM. MOYENI HIGH (S28.98027 E31.65312) 27.2 KM.



LGKZNG48-2019-MAR

**REGION: ALL** 

1) Application Number: APP0108706

3) Applicant: 
MLALAZI TRADING AND MULTI-PURPOSE 4) PRIMARY CO-OPERATIVE LIMITED

**ID NO**. 2010/001997/24

Association: NOT AVAILABLE

5) Existing Licence Holder: NOT APPLICABLE

**ID NO. NOT APPLICABLE** 

2) Gazette Number: LGKZNG48-2019-MAR

4) Applicant Address: PO BOX 5044 ESHOWE 3815

6) Existing Licence Holder Address:

NOT APPLICABLE

7) Type of application: NEW OPERATING LICENCE 8) Operating Licence Number: NOTAVAILABLE

9) Vehicle Type: BUS 10) 1 X 66 (SEATED) + 25 (STANDING)

11) Region: UTHUNGULU

12.1 | 008 QEDUMONA STORE TO ESHOWE RANK END 17.1 KM

QEDUMONA STORE (S28.93857 E31.37776). GET ON UNPAVED ROAD AND DRIVE EAST. TURN RIGHT ONTO UNPAVED ROAD 472 M. TURN LEFT ONTO UNPAVED ROAD 2.5 KM. TURN LEFT ONTO WINDHAM RD 11.0 KM. TURN RIGHT ONTO KANGELA ST 12.0 KM. TURN RIGHT ONTO OSBORN RD 15.4 KM. ENTER ROUNDABOUT OSBORN RD 15.8 KM. TAKE THE 3RD LEFT ONTO OSBORN RD 15.8 KM. TURN RIGHT ONTO ROAD 16.6 KM. ESHOWE RANK ENTRANCE 16.6 KM. GET ON ROAD AND DRIVE NORTHWEST 16.6 KM. ESHOWE RANK END (S28.89723 E31.46279) 17.1 KM.

008.1 ESHOWE RANK START TO QEDUMONA STORE 17.4 KM

ESHOWE RANK START (\$28.89711 E31.46254). GET ON ROAD AND DRIVE SOUTH. ESHOWE RANK EXIT 321 M. TURN LEFT ONTO MAIN ST 325 M. ENTER ROUND ABOUT 566 M. TAKE THE 2ND LEFT ONTO OSBORN RD 587 M. ENTER ROUNDABOUT OSBORN RD 1.6 KM. TAKE THE 1ST LEFT ONTO OSBORN RD 1.6 KM. TURN LEFT ONTO KANGELA ST 2.0 KM. TURN LEFT ONTO WINDHAM RD 5.4 KM. TURN RIGHT ONTO D356 6.4 KM. KEEP LEFT ONTO MATHIBELANA 12.6 KM. TURN RIGHT ONTO UNPAVED ROAD 14.9 KM. QEDUMONA STORE (\$28.93857 E31.37776) 17.4 KM.

011 GCININHLIZIYO TO ESHOWE RANK END 26.9 KM

GCININHLIZIYO (S28.79365 E31.37345). GET ON UNPAVED ROAD AND DRIVE NORTH. UNPAVED ROAD2 5.7 KM

TURN LEFT ONTO [TAR] 9.0 KM. GET ON KANGELA ST AND DRIVE EAST 24.2 KM. TURN RIGHT ONTO OSBORN RD 25.3 KM. ENTER ROUNDABOUT OSBORN RD 25.6 KM. TAKE THE 3RD LEFT ONTO OSBORN RD 25.7 KM. TURN RIGHT ONTO ROAD 26.5 KM. ESHOWE RANK ENTRANCE 26.5 KM. GET ON ROAD AND DRIVE NORTHWEST 26.5 KM. ESHOWE RANK END (S28.89723 E31.46279) 26.9 KM.

011.1 ESHOWE RANK START TO GCININHLIZIYO 27.2 KM

ESHOWE RANK (\$28.89711 E31.46254). GET ON ROAD AND DRIVE SOUTH. ESHOWE RANK EXIT 321 M. TURN LEFT ONTO MAIN ST 325 M. ENTER ROUNDABOUT 66 M. TAKE THE 2ND LEFT ONTO OSBORN RD 587 M. ENTER ROUNDABOUT OSBORN RD 1.6 KM. TAKE THE 1ST LEFT ONTO OSBORN RD 1.6 KM. TURN LEFT ONTO KANGELA ST 2.0 KM. TURN RIGHT ONTO NGOJE 18.2 KM. UNPAVED ROAD1 20.8 KM. GET ON UNPAVED ROAD AND DRIVE NORTHWEST 20.8 KM. GCININHLIZIYO (\$28.79365 E31.37345) 27.2 KM. 012 NKANINI TO ESHOWE RANK END 9.2 KM NKANINI (\$28.91950 E31.42518). GET ON UNPAVED ROAD AND DRIVE EAST. TURN LEFT ONTO WINDHAM RD 3.2 KM. TURN RIGHT ONTO KANGELA ST 4.2 KM. TURN RIGHT ONTO OSBORN RD 7.6 KM. ENTER ROUNDABOUT OSBORN RD 7.9 KM. TAKE THE 3RD LEFT ONTO OSBORN RD 8.0 KM. TURN RIGHT ONTO ROAD 8.8 KM. ESHOWE RANK ENTRANCE 8.8 KM. GET ON ROAD AND DRIVE NORTHWEST 8.8 KM. ESHOWE RANK END (\$28.89723 E31.46279) 9.2 KM. 012.1 ESHOWE RANK START TO NKANINI 9.6 KM

ESHOWE RANK (\$28.89711 E31.46254). GET ON ROAD AND DRIVE SOUTH. ESHOWE RANK EXIT 321 M. TURN LEFT ONTO MAIN ST 325 M. ENTER ROUNDABOUT 566 M. TAKE THE 2ND LEFT ONTO OSBORN RD 587 M. ENTER ROUNDABOUT OSBORN RD 1.6 KM. TAKE THE 1ST LEFT ONTO OSBORN RD 1.6 KM. TURN LEFT ONTO KANGELA ST 2.0 KM. TURN LEFT ONTO WINDHAM RD 5.4 KM. TURN RIGHT ONTO D356 6.4 KM. TURN LEFT ONTO UNPAVED ROAD 8.2 KM. NKANINI (\$28.91950 E31.42518) 9.6 KM.

014 KING DINIZULU LOCATION TO NKANINI 9.5 KM

KING DINIZULU LOCATION (S28.89177 E31.49227). GET ON KANGELA ST AND DRIVE WEST. TURN LEFT ONTO WINDHAM RD 5.4 KM. TURN RIGHT ONTO D356 6.4 KM. TURN LEFT ONTO UNPAVED ROAD 8.2 KM. NKANINI (S28.91950 E31.425180 9.5 KM.

102 MHTATHUZANA (MZIMELA PRIMARY) TO KING DINIZULU LOCATION 25.8 KM

MHTATHUZANA (MZIMELA PRIMARY) (S28.86660 E31.59929). GET ON UNPAVED ROAD AND DRIVE WEST. UNPAVED ROAD7 2.3 KM. GET ON UNPAVED ROAD AND DRIVE SOUTHWEST 2.3 KM. TURN LEFT ONTO P230 11.0 KM. TURN LEFT ONTO R66 15.1 KM. TURN LEFT ONTO KANGELA ST 21.4 KM.

ZWELITHINI HIGH 24.0 KM. TURN RIGHT ONTO ROAD 24.0 KM. TURN RIGHT ONTO NKANYEZI ST 24.3 KM.



LGKZNG48-2019-MAR

**REGION: ALL** 

GCWALULWLAZI HIGH 24.5 KM. GET ON NKANYEZI ST AND DRIVE WEST 24.5 KM. TURN RIGHT ONTO KING DINIZULU RD 24.7 KM. TURN LEFT ONTO INKOSI NDWANDWE RD 25.2 KM. UMBAMBISWANO HIGH 25.3 KM. GET ON INKOSI NDWANDWE RD AND DRIVE SOUTHWEST 25.3 KM. KING DINIZULU LOCATION (S28.89177 E31.49227) 25.8 KM.

102.1 KING DINIZULU LOCATION TO MHTATHUZANA (MZIMELA PRIMARY) 22.6 KM

KING DINIZULU LOCATION (S28.89177 E31.49227). GÈT ON KANGELA ST ÁND DRIVE WEST. TURN RIGHT ONTO R66 1.3 KM. TURN RIGHT ONTO P230 7.6 KM. TURN RIGHT ONTO UNPAVED ROAD 11.6 KM. TURN RIGHT ONTO UNPAVED ROAD 17.6 KM. UNPAVED ROAD7 20.3 KM. GET ON UNPAVED ROAD AND DRIVE NORTHEAST 20.3 KM. MHTATHUZANA (MZIMELA PRIMARY) (S28.86660 E31.59929) 22.6 KM.

102.2 ESHOWE RANK START TO MHTATHUZANA (MZIMELA PRIMARY) 24.0 KM

ESHOWE RANK START (\$28.89711 E31.46254). GÈT ON ROAD AND DRIVE SOUTH. ESHOWE RANK EXIT 321 M. TURN LEFT ONTO MAIN ST 325 M. ENTER ROUNDABOUT 566 M. TAKE THE 2ND LEFT ONTO OSBORN RD 587 M. ENTER ROUNDABOUT OSBORN RD 1.6 KM. TAKE THE 1ST LEFT ONTO OSBORN RD 1.6 KM. TURN RIGHT ONTO KANGELA STREET 2.0 KM. TURN LEFT ONTO R66 2.7 KM. TURN RIGHT ONTO P230 9.0 KM. TURN RIGHT ONTO UNPAVED ROAD 13.1 KM. TURN RIGHT ONTO UNPAVED ROAD 19.0 KM. UNPAVED ROAD4 21.8 KM. GET ON UNPAVED ROAD AND DRIVE SOUTHEAST 21.8 KM. MHTATHUZANA (MZIMELA PRIMARY) (\$28.86660 E31.59929) 24.0 KM.

ESIQWQENI (S28.85060 E31.53300). GET ON UNPAVED ROAD AND DRIVE WEST. TURN RIGHT ONTO UNPAVED ROAD 3.0 KM. TURN LEFT ONTO R66 5.7 KM. TURN RIGHT ONTO KANGELA ST 11.8 KM. TURN LEFT ONTO OSBORN RD 12.5 KM. ENTER ROUNDABOUT OSBORN RD 12.8 KM. TAKE THE 3RD LEFT ONTO OSBORN RD 12.9 KM. TURN RIGHT ONTO ROAD 13.7 KM. ESHOWE RANK ENTRANCE13.7 KM. GET ON ROAD AND DRIVE NORTHWEST 13.7 KM. ESHOWE RANK END (S28.89723 E31.46279) 14.1 KM. 103.1 ESHOWE RANK START TO ESIQWQENI 14.5 KM

ESHOWE RANK START (\$28.89711 E31.46254). GET ON ROAD AND DRIVE SOUTH. ESHOWE RANK EXIT 321 M. TURN LEFT ONTO MAIN ST 325 M. ENTER ROUNDABOUT 566 M. TAKE THE 2ND LEFT ONTO OSBORN RD 587 M. ENTER ROUNDABOUT OSBORN RD 1.6 KM. TAKE THE 1ST LEFT ONTO OSBORN RD 1.6 KM. TURN RIGHT ONTO KANGELA ST 2.0 KM. TURN LEFT ONTO R66 2.7 KM. TURN RIGHT ONTO UNPAVED ROAD 8.6 KM. UNPAVED ROAD6 8.7 KM. GET ON UNPAVED ROAD AND DRIVE SOUTHEAST 8.7 KM. TURN RIGHT ONTO UNPAVED ROAD 8.7 KM. TURN LEFT ONTO UNPAVED ROAD 12.5 KM. ESIQWQENI (\$28.85060 E31.53300) 14.5 KM.

103.2 ESIQWQENI TO ESHOWE RANK END VIA HOSPITAL 15.8 KM

ESIQWQENI (\$28.85060 E31.53300). GET ON UNPAVED ROAD AND DRIVE WEST. TURN RIGHT ONTO UNPAVED ROAD 3.0 KM. TURN LEFT ONTO R66 5.7 KM. TURN RIGHT ONTO KANGELA ST 11.8 KM. ESHOWE HOSPITAL (\$28.88877 E31.46598) 13.2 KM. TURN LEFT ONTO CLARKE ST 13.3 KM. ESHOWE HOSPITAL TURN AROUND 13.3 KM. PERFORM A U-TURN BACK ONTO CLARKE ST 13.3 KM. TURN RIGHT ONTO KANGELA ST 13.4 KM. TURN RIGHT ONTO OSBORN RD 14.2 KM. ENTER ROUNDABOUT OSBORN RD 14.5 KM. TAKE THE 3RD LEFT ONTO OSBORN RD 14.6 KM. TURN RIGHT ONTO ROAD 15.4 KM. ESHOWE RANK ENTRANCE 15.4 KM. GET ON ROAD AND DRIVE NORTHWEST 15.4 KM. ESHOWE RANK END (\$28.89723 E31.46279) 15.8 KM.

104 DANGWENI TO ESHOWE RANK END 13.0 KM

DANGWENI (\$28.80734 E31.50772). GET ON UNPAVED ROAD AND DRIVE SOUTHEAST. TURN RIGHT ONTO R66 59 M. TURN RIGHT ONTO KANGELA ST 10.6 KM. TURN LEFT ONTO OSBORN RD11.3 KM. ENTER ROUNDABOUT OSBORN RD 11.7 KM. TAKE THE 3RD LEFT ONTO OSBORN RD 11.7 KM. TURN RIGHT ONTO ROAD 12.5 KM. ESHOWE RANK ENTRANCE 12.5 KM. GET ON ROAD AND DRIVE NORTHWEST 12.5 KM. ESHOWE RANK END (\$28.89723 E31.46279) 13.0 KM.

104.1 ESHOWE RANK START TO DANGWENI 13.3 KM

ESHOWE RANK START (\$28.89711 E31.46254). GET ON ROAD AND DRIVE SOUTH. ESHOWE RANK EXIT 321 M. TURN LEFT ONTO MAIN ST 325 M. ENTER ROUNDABOUT 566 M. TAKE THE 2ND LEFT ONTO OSBORN RD 587 M. ENTER ROUNDABOUT OSBORN RD 1.6 KM. TAKE THE 1ST LEFT ONTO OSBORN RD 1.6 KM. TURN RIGHT ONTO KANGELA ST 2.0 KM. TURN LEFT ONTO R66 2.7 KM. TURN LEFT ONTO UNPAVED ROAD 13.3 KM. DANGWENI (\$28.80734 E31.50772) 13.3 KM.

105 ESHOWE RANK START TO KING DINIZULU LOCATION 7.1 KM ESHOWE RANK START (S28.89711 E31.46254). GET ON ROAD AND DRIVE SOUTH. ESHOWE RANK EXIT 21 M. TURN LEFT ONTO MAIN ST 325 M. ENTER ROUNDABOUT 566 M. TAKE THE 2ND LEFT ONTO OSBORN RD 587 M. ENTER ROUNDABOUT OSBORN RD 1.6 KM. TAKE THE 1ST LEFT ONTO OSBORN RD 1.6 KM. TURN RIGHT ONTO KANGELA ST 2.0 KM. TURN LEFT ONTO INKOSI NDWANDWE RD 3.9 KM. UMBAMBISWANO HIGH 4.4 KM. GET ON INKOSI NDWANDWE RD AND DRIVE NORTHEAST 4.4 KM. TURN RIGHT ONTO NDLEA ST 4.6 KM. TURN LEFT ONTO NKANYEZI ST 5.1 KM. GCWALULWLAZI HIGH 5.2 KM. GET ON NKANYEZI ST AND DRIVE EAST 5.2 KM. TURN LEFT ONTO ROAD 5.4 KM. ZWELITHINI HIGH 5.7 KM. TURN RIGHT ONTO BEREA 5.7 KM. KING DINIZULU LOCATION (S28.89177 E31.49227) 7.1 KM.

105.1 KING DINIZULU LOCATION TO ESHOWE RANK END 3.6 KM

KING DINIZULU LOCATION (S28.89177 E31.49227). GET ON KANGELA ST AND DRIVE WEST. TURN LEFT



LGKZNG48-2019-MAR

**REGION: ALL** 

ONTO OSBORN RD 2.0 KM. ENTER ROUNDABOUT OSBORN RD 2.3 KM. TAKE THE 3RD LEFT ONTO OSBORN RD 2.3 KM. TURN RIGHT ONTO ROAD 3.1 KM. ESHOWE RANK ENTRANCE 3.1 KM. GET ON ROAD AND DRIVE NORTHWEST 3.1 KM. ESHOWE RANK END (\$28.89723 E31.46279) 3.6 KM. 105.2 ESHOWE HOSPITAL TO KING DINIZULU LOCATION 6.1 KM

ESHOWE HOSPITAL (\$28.88877 E31.46598). GET ON KANGELA ST AND DRIVE WEST. TURN LEFT ONTO CLARKE ST 78 M. ESHOWE HOSPITAL TURN AROUND 131 M. PERFORM A U-TURN BACK ONTO CLARKE ST 134 M. TURN RIGHT ONTO KANGELA ST 184 M. TURN LEFT ONTO INKOSI NDWANDWE RD 2.9 KM. UMBAMBISWANO HIGH 3.4 KM. GET ON INKOSI NDWANDWE RD AND DRIVE NORTHEAST 3.4 KM. TURN RIGHT ONTO NDLEA ST 3.6 KM. TURN LEFT ONTO NKANYEZI ST 4.1 KM. GET ON NKANYEZI ST AND DRIVE EAST 4.3 KM. TURN LEFT ONTO ROAD 4.4 KM. ZWELITHINI HIGH 4.7 KM. TURN RIGHT ONTO BEREA 4.7 KM. KING DINIZULU LOCATION (\$28.89177 E31.49227) 6.1 KM.

105.3 KING DINIZULU LOCATION TO ESHOWE HOSPITAL 5.9 KM

KING DINIZULU LOCATION (S28.89177 E31.49227). GET ON INKOSI NDWANDWE RD AND DRIVE NORTHEAST. UMBAMBISWANO HIGH 458 M. GET ON INKOSI NDWANDWE RD AND DRIVE NORTHEAST 458 M. TURN RIGHT ONTO NDLEA ST 637 M. TURN LEFT ONTO NKANYEZI ST 1.1 KM. GCWALULWLAZI HIGH 1.3 KM. GET ON NKANYEZI ST AND DRIVE EAST 1.3 KM. TURN LEFT ONTO ROAD 1.5 KM. ZWELITHINI HIGH 1.8 KM. TURN RIGHT ONTO BEREA 1.8 KM. ESHOWE HOSPITAL (S28.88877 E31.46598) 5.9 KM

105.4 ESHOWE RANK START TO KING DINIZULU LOCATION VIA HOSPITAL 8.8 KM ESHOWE RANK START (S28.89711 E31.46254). GET ON ROAD AND DRIVE SOUTH. ESHOWE RANK EXIT 321 M

TURN LEFT ONTO MAIN ST 325 M. ENTER ROUNDABOUT 566 M. TAKE THE 2ND LEFT ONTO OSBORN RD 587 M. ENTER ROUNDABOUT OSBORN RD 1.6 KM. TAKE THE 1ST LEFT ONTO OSBORN RD 1.6 KM. TURN LEFT ONTO KANGELA ST 2.0 KM. TURN LEFT ONTO CLARKE ST 2.8 KM. ESHOWE HOSPITAL TURN AROUND 2.8 KM. PERFORM A U-TURN BACK ONTO CLARKE ST 2.8 KM. TURN RIGHT ONTO KANGELA ST 2.9 KM. ESHOWE HOSPITAL (\$28.88877 E31.46598) 3.0 KM. TURN LEFT ONTO INKOSI NDWANDWE RD 5.6 KM. UMBAMBISWANO HIGH 6.1 KM. GET ON INKOSI NDWANDWE RD AND DRIVE NORTHEAST 6.1 KM. TURN RIGHT ONTO NDLEA ST 6.3 KM. TURN LEFT ONTO NKANYEZI ST 6.8 KM. GCWALULWLAZI HIGH 7.0 KM. GET ON NKANYEZI ST AND DRIVE EAST 7.0 KM. TURN LEFT ONTO ROAD 7.1 KM. ZWELITHINI HIGH 7.4 KM. TURN RIGHT ONTO BEREA 7.4 KM. KING DINIZULU LOCATION (\$28.89177 E31.49227) 8.8 KM. 105.5 KING DINIZULU LOCATION TO ESHOWE RANK END VIA HOSPITAL 6.8 KM

KING DINIZULU LOCATION (\$28.89177 E31.49227). GET ON INKOSI NDWANDWE RD AND DRIVE NORTHEAST. UMBAMBISWANO HIGH 458 M. GET ON INKOSI NDWANDWE RD AND DRIVE NORTHEAST 458 M. TURN RIGHT ONTO NDLEA ST 637 M. TURN LEFT ONTO NKANYEZI ST 1.1 KM. GCWALULWLAZI HIGH 1.3 KM. GET ON NKANYEZI ST AND DRIVE EAST 1.3 KM. TURN LEFT ONTO ROAD 1.5 KM. ZWELITHINI HIGH 1.8 KM. TURN RIGHT ONTO BEREA 1.8 KM. TURN LEFT ONTO OSBORN RD 5.1 KM. ENTER ROUNDABOUT OSBORN RD 5.5 KM. TAKE THE 3RD LEFT ONTO OSBORN RD 5.5 KM. TURN RIGHT ONTO ROAD 6.3 KM. ESHOWE RANK ENTRANCE 6.3 KM. GET ON ROAD AND DRIVE NORTHWEST 6.3 KM. ESHOWE RANK END (\$28.89723 E31.46279) 6.8 KM.

105.6 KING DINIZULU LOCATION TO ESHOWE RANK END VIA HOSPITAL 5.3 KM

KING DINIZULU LOCATION (S28.89177 E31.49227). GET ON KANGELA ST AND DRIVE WEST. ESHOWE HOSPITAL (S28.88877 E31.46598) 2.7 KM. TURN LEFT ONTO CLARKE ST 2.8 KM. ESHOWE HOSPITAL TURN AROUND 2.8 KM. PERFORM A U-TURN BACK ONTO CLARKE ST 2.8 KM. TURN RIGHT ONTO KANGELA ST 2.9 KM. TURN RIGHT ONTO OSBORN RD 3.7 KM. ENTER ROUNDABOUT OSBORN RD 4.0 KM. TAKE THE 3RD LEFT ONTO OSBORN RD 4.1 KM. TURN RIGHT ONTO ROAD 4.8 KM. ESHOWE RANK ENTRANCE 4.9 KM. GET ON ROAD AND DRIVE NORTHWEST 4.9 KM. ESHOWE RANK END (S28.89723 E31.46279) 5.3 KM.

105.7 KING DINIZULU LOCATION TO ESHOWE RANK END VIA HOSPITAL 8.5 KM KING DINIZULU LOCATION (\$28.89177 E31.49227). GET ON INKOSI NDWANDWE RD AND DRIVE NORTHEAST. UMBAMBISWANO HIGH 458 M. GET ON INKOSI NDWANDWE RD AND DRIVE NORTHEAST 458 M. TURN RIGHT ONTO NDLEA ST 637 M. TURN LEFT ONTO NKANYEZI ST 1.1 KM. GCWALULWLAZI HIGH 1.3 KM. GET ON NKANYEZI ST AND DRIVE EAST 1.3 KM. TURN LEFT ONTO ROAD 1.5 KM. ZWELITHINI HIGH 1.8 KM. TURN RIGHT ONTO BEREA 1.8 KM. ESHOWE HOSPITAL (\$28.88877 E31.46598) 5.9 KM. TURN LEFT ONTO CLARKE ST 5.9 KM. ESHOWE HOSPITAL TURN AROUND 6.0 KM. PERFORM A U-TURN BACK ONTO CLARKE ST 6.0 KM. TURN RIGHT ONTO KANGELA ST 6.0 KM. TURN RIGHT ONTO OSBORN RD 6.9 KM. ENTER ROUNDABOUT OSBORN RD 7.2 KM. TAKE THE 3RD LEFT ONTO OSBORN RD 7.2 KM. TURN RIGHT ONTO ROAD 8.0 KM. ESHOWE RANK ENTRANCE 8.0 KM. GET ON ROAD AND DRIVE NORTHWEST 8.0 KM. ESHOWE RANK ENTRANCE 8.1.46279) 8.5 KM.

105.8 KING DINIZULU LOCATION TO ESHOWE HOSPITAL 2.7 KM

KING DINIZULU LOCATION (S28.89177 E31.49227). GET ON KANGELA ST AND DRIVE WEST. ESHOWE HOSPITAL (S28.88877 E31.46598) 2.7 KM.

105.9 ESHOWE HOSPITAL TO KING DINIZULU LOCATION 6.1 KM

ESHOWE HOSPITAL (S28.88877 E31.46598). GET ON KANGELA ST AND DRIVE WEST. TURN LEFT ONTO CLARKE ST 78 M. ESHOWE HOSPITAL TURN AROUND 131 M. PERFORM A U-TURN BACK ONTO CLARKE



LGKZNG48-2019-

**REGION: ALL** 

ST 134 M. TURN RIGHT ONTO KANGELA ST 184 M. TURN LEFT ONTO INKOSI NDWANDWE RD 2.9 KM. UMBAMBISWANO HIGH 3.4 KM. GET ON INKOSI NDWANDWE RD AND DRIVE NORTHEAST 3.4 KM. TURN RIGHT ONTO NDLEA ST 3.6 KM. TURN LEFT ONTO NKANYEZI ST 4.1 KM. GCWALULWLAZI HIGH 4.3 KM. GET ON NKANYEZI ST AND DRIVE EAST 4.3 KM. TURN LEFT ONTO ROAD 4.4 KM. ZWELITHINI HIGH 4.7 KM. TURN RIGHT ONTO BEREA 4.7 KM. KING DINIZULU LOCATION (S28.89177 E31.49227) 6.1 KM. 106 ESHOWE RANK START TO KING DINIZULU LOCATION 3.9 KM

ESHOWE RANK START (\$28.89711 E31.46254). GET ON ROAD AND DRIVE SOUTH. ESHOWE RANK EXIT 321 M. TURN LEFT ONTO MAIN ST 325 M. ENTER ROUNDABOUT 566 M. TAKE THE 2ND LEFT ONTO OSBORN RD 587 M. ENTER ROUNDABOUT OSBORN RD 1.6 KM. TAKE THE 1ST LEFT ONTO OSBORN RD 1.6 KM. TURN RIGHT ONTO KANGELA ST 2.0 KM. KING DINIZULU LOCATION (\$28.89177 E31.49227) 3.9 KM

107 NOZANDLA TO ESHOWE RANK END VIA MPUMAZI 19.7 KM

NOZANDLA (\$28.91476 E31.60509). GET ON UNPAVED ROAD AND DRIVE NORTHEAST. TURN LEFT ONTO UNPAVED ROAD 1.2 KM. MPUMAZI PRIMARY 5.6 KM. TURN LEFT ONTO UNPAVED ROAD 6.8 KM. THAWINI AND UNPAVED ROAD 11.3 KM. KEEP RIGHT ONTO ROAD 12.6 KM. TURN LEFT ONTO OSBORN RD 18.1 KM. ENTER ROUNDABOUT OSBORN RD 18.4 KM. TAKE THE 3RD LEFT ONTO OSBORN RD 18.5 KM. TURN RIGHT ONTO ROAD 19.3 KM. ESHOWE RANK ENTRANCE 19.3 KM. GET ON ROAD AND DRIVE NORTHWEST 19.3 KM. ESHOWE RANK END (\$28.89723 E31.46279) 19.7 KM.

107.1 ESHOWE RANK START TO NOZANDLA VIA MPUMAZI 20.1 KM

ESHOWE RANK START (\$28.89711 E31.46254). GET ON ROAD AND DRIVE SOUTH. ESHOWE RANK EXIT 321 M. TURN LEFT ONTO MAIN ST 325 M. ENTER ROUNDABOUT 566 M. TAKE THE 2ND LEFT ONTO OSBORN RD 587 M. ENTER ROUNDABOUT OSBORN RD 1.6 KM. TAKE THE 1ST LEFT ONTO OSBORN RD 1.6 KM. TURN RIGHT ONTO KANGELA ST 2.0 KM. TURN LEFT ONTO KANGELA ST 4.8 KM. BEAR RIGHT ONTO ROAD 5.7 KM. BEAR RIGHT ONTO ROAD 6.0 KM. KEEP RIGHT ONTO ROAD 8.2 KM. KEEP RIGHT ONTO THAWINI 8.6 KM. UNPAVED ROAD 9.0 KM. GET ON UNPAVED ROAD AND DRIVE EAST 9.0 KM. TURN LEFT ONTO ALLEY 11.8 KM. MPUMAZI PRIMARY 14.5 KM. TURN RIGHT ONTO UNPAVED ROAD 18.8 KM. NOZANDLA (\$28.91476 E31.60509) 20.1 KM.

110 ESHOWE RANK START TO AMATIKULU PRIMARY 35.6 KM

ESHOWE RANK START (\$28.89711 E31.46254). GET ON ROAD AND DRIVE SOUTH. ESHOWE RANK EXIT 321 M. TURN LEFT ONTO MAIN ST 325 M. ENTER ROUNDABOUT 566 M. TAKE THE 2ND LEFT ONTO OSBORN RD 587 M. ENTER ROUNDABOUT OSBORN RD 1.6 KM. TAKE THE 1ST LEFT ONTO OSBORN RD 1.6 KM. TURN RIGHT ONTO KANGELA ST 2.0 KM. GET ON KANGELA ST AND DRIVE EAST 2.7 KM. TURN RIGHT ONTO R66 2.7 KM. TURN RIGHT ONTO D134 23.2 KM. TURN LEFT ONTO KUDU RD 23.5 KM TURN RIGHT ONTO ROAD 24.2 KM. TURN LEFT ONTO MCCULLUM ST 24.5 KM. TURN RIGHT ONTO CHEESEMAN RD 25.0 KM. TURN RIGHT ONTO MAIN ST 25.2 KM. TURN LEFT ONTO COMMERCIAL RD 25.3 KM. TURN RIGHT ONTO COMMERICAL RD 25.5 KM. TURN RIGHT ONTO MCCULLUM ST 26.0 KM. GET ON MCCULLUM ST AND DRIVE NORTH 26.1 KM. TURN RIGHT ONTO MAIN ST 26.2 KM. GINGINDLOVU RANK (\$29.03043 E31.58266) 26.6 KM. GET ON MAIN ST AND DRIVE EAST 26.6 KM. TURN RIGHT ONTO R102 27.3 KM. TURN RIGHT ONTO [UNPAVED/GRAVEL] 29.0 KM. TURN RIGHT ONTO ROAD 35.1 KM. AMATIKULU PRIMARY (\$29.04773 E31.52573) 35.6 KM.

110.1 AMATIKULU PRIMARY TO ESHOWE RANK END 35.3 KM

AMATIKULU PRIMARY (\$29.04773 E31.52573). GET ON ROAD AND DRIVE SOUTHEAST. TURN LEFT ONTO [UNPAVED/GRAVEL] 527 M. TURN LEFT ONTO R102 6.6 KM. TURN LEFT ONTO MCCULLUM ST 8.3 KM. GINGINDLOVU RANK (\$29.03043 E31.58266) 9.1 KM. GET ON MAIN ST AND DRIVE WEST 9.1 KM. TURN LEFT ONTO MCCULLUM ST 9.4 KM. GET ON MCCULLUM ST AND DRIVE SOUTH 9.5 KM. TURN LEFT ONTO LAMB ST 9.6 KM. TURN LEFT ONTO COMMERICAL RD 10.1 KM. TURN RIGHT ONTO MAIN ST 10.3 KM. TURN LEFT ONTO CHEESEMAN RD 10.5 KM. TURN RIGHT ONTO KUDU RD 11.1 KM. TURN LEFT ONTO NAIKERVIULC 11.4 KM. TURN RIGHT ONTO D134 12.2 KM. TURN LEFT ONTO R66 12.4 KM. TURN LEFT ONTO KANGELA ST 33.0 KM. TURN LEFT ONTO OSBORN RD 33.7 KM. ENTER ROUNDABOUT OSBORN RD 34.0 KM. TAKE THE 3RD LEFT ONTO OSBORN RD 34.1 KM. TURN RIGHT ONTO ROAD 34.9 KM. GET ON ROAD AND DRIVE NORTHWEST 34.9 KM. ESHOWE RANK ENTRANCE 34.9 KM. GET ON ROAD AND DRIVE NORTHWEST 34.9 KM. ESHOWE RANK ENTRANCE 34.9 KM. GET ON ROAD AND DRIVE NORTHWEST 34.9 KM. ESHOWE RANK ENTRANCE 34.9 KM. GET ON ROAD AND DRIVE NORTHWEST 34.9 KM. ESHOWE RANK END (\$28.89723 E31.46279) 35.3 KM. 110.2 AMATIKULU PRIMARY TO GINGINDLOVU RANK 10.1 KM

AMATIKULU PRIMARY (S29.04773 E31.52573). GET ON ROAD AND DRIVE SOUTHEAST. TURN LEFT ONTO [UNPAVED/GRAVEL] 527 M. TURN LEFT ONTO R102 6.6 KM. TURN LEFT ONTO MCCULLUM ST 8.3 KM. TURN LEFT ONTO COMMERICAL RD 8.8 KM. TURN RIGHT ONTO COMMERICAL RD 9.0 KM. TURN RIGHT ONTO MCCULLUM ST 9.5 KM. GET ON MCCULLUM ST AND DRIVE NORTH 9.6 KM. TURN RIGHT ONTO MAIN ST 9.8 KM. GINGINDLOVU RANK (S29.03043 E31.58266) 10.1 KM.

110.3 GINGINDLOVU RANK TO AMATIKULU PRIMARY 9.1 KM

GINGINDLOVU RANK (S29.03043 E31.58266). GET ON MAIN ST AND DRIVE EAST. TURN RIGHT ONTO R102 716 M. TURN RIGHT ONTO [UNPAVED/GRAVEL] 2.4 KM. TURN RIGHT ONTO ROAD 8.5 KM. AMATIKULU PRIMARY (S29.04773 E31.52573) 9.1 KM.

113 ESHOWE RANK START TO MAKHILIMBA 23.3 KM

ESHOWE RANK START (S28.89711 E31.46254). GET ON ROAD AND DRIVE SOUTH. ESHOWE RANK EXIT



LGKZNG48-2019-MAR

**REGION: ALL** 

321 M. TURN LEFT ONTO MAIN ST 325 M. ENTER ROUNDABOUT ROUNDABOUT 566 M. TAKE THE 3RD LEFT ONTO JOHN ROSS HWY 618 M. TURN LEFT ONTO D884 14.6 KM. GET ON EMAHUBHU AND DRIVE NORTHEAST 14.7 KM. GET ON D884 AND DRIVE NORTH 16.3 KM. TURN RIGHT ONTO D884 16.9 KM. TURN LEFT ONTO UNPAVED ROAD 17.5 KM. UNPAVED ROAD AND MAQHULU 19.8 KM. TURN LEFT ONTO UNPAVED ROAD 19.8 KM. MAKHILIMBA (S28.91850 E31.57320) 23.3 KM.

113.1 MAKHILIMBA TO ESHOWE RANK END 23.4 KM

MAKHILIMBA (S28.91850 E31.57320). GET ON UNPAVED ROAD AND DRIVE EAST. GET ON UNPAVED ROAD AND DRIVE SOUTHEAST 3.5 KM. TURN RIGHT ONTO MAQHULU 3.5 KM. TURN RIGHT ONTO HEMFANE 5.8 KM. GET ON D884 AND DRIVE SOUTHWEST 7.3 KM. TURN RIGHT ONTO R66 8.6 KM. KEEP LEFT ONTO JOHN ROSS HWY 19.7 KM. ENTER ROUNDABOUT ROUNDABOUT 22.7 KM. TAKE THE 3RD LEFT ONTO OSBORN RD 22.7 KM. TURN LEFT ONTO ROAD 22.9 KM. ESHOWE RANK ENTRANCE 22.9 KM. GET ON ROAD AND DRIVE NORTHWEST 22.9 KM. ESHOWE RANK END (S28.89723 E31.46279) 23.4 KM. 113.2 MAKHILIMBA TO ESHOWE RANK END VIA HOSPITAL 26.3 KM

MAKHILIMBA (\$28.91850 E31.57320). GET ON UNPAVED ROAD AND DRIVE EAST. TURN RIGHT ONTO MAQHULU 3.5 KM. UNPAVED ROAD3 4.3 KM. GET ON UNPAVED ROAD AND DRIVE SOUTHWEST 4.3 KM. TURN RIGHT ONTO HEMFANE 5.8 KM. GET ON D884 AND DRIVE SOUTH 7.0 KM. TURN RIGHT ONTO R66 8.6 KM. TURN LEFT ONTO KANGELA ST 22.2 KM. ESHOWE HOSPITAL (\$28.88877 E31.46598) 23.6 KM. TURN LEFT ONTO CLARKE ST 23.7 KM. ESHOWE HOSPITAL TURN AROUND 23.8 KM. PERFORM A UTURN BACK ONTO CLARKE ST 23.8 KM. TURN RIGHT ONTO KANGELA ST 23.8 KM. TURN RIGHT ONTO OSBORN RD 24.6 KM. ENTER ROUNDABOUT OSBORN RD 25.0 KM. TAKE THE 3RD LEFT ONTO OSBORN RD 25.0 KM. TURN RIGHT ONTO ROAD 25.8 KM. ESHOWE RANK ENTRANCE 25.8 KM. GET ON ROAD AND DRIVE NORTHWEST 25.8 KM. ESHOWE RANK END (\$28.89723 E31.46279) 26.3 KM.

113.3 ESHOWE RANK START TO MAKHILIMBA VIA HOSPITAL 26.6 KM

ESHOWE RANK START (\$28.89711 E31.46254). GET ON ROAD AND DRIVE SOUTH. ESHOWE RANK EXIT 321 M. TURN LEFT ONTO MAIN ST 325 M. ENTER ROUNDABOUT ROUNDABOUT 566 M. TAKE THE 2ND LEFT ONTO OSBORN RD 587 M. ENTER ROUNDABOUT OSBORN RD 1.6 KM. TAKE THE 1ST LEFT ONTO OSBORN RD 1.6 KM. TURN LEFT ONTO KANGELA ST 2.0 KM. TURN LEFT ONTO CLARKE ST 2.8 KM. ESHOWE HOSPITAL TURN AROUND. 2.8 KM. PERFORM A U-TURN BACK ONTO CLARKE ST 2.8 KM. TURN RIGHT ONTO KANGELA ST 2.9 KM. ESHOWE HOSPITAL (\$28.88877 E31.46598) 3.0 KM. TURN RIGHT ONTO R66 4.4 KM. TURN LEFT ONTO D884 18.0 KM. TURN RIGHT ONTO D884 20.2 KM. TURN LEFT ONTO UNPAVED ROAD 20.8 KM. UNPAVED ROAD 32.3 KM. GET ON UNPAVED ROAD AND DRIVE NORTHEAST 22.3 KM. TURN LEFT ONTO UNPAVED ROAD (MFIHLO PRIMARY) TO ESHOWE RANK END 9.2 KM

KWA-KHOZA / NGOGO (MFIÌLO PRIMARY) (S28.94646 E31.44384). GET ON MABHUDLE AND DRIVE NORTH. TURN LEFT ONTO RESIDENCY RD 7.2 KM. TURN LEFT ONTO WINDHAM RD 7.4 KM. TURN RIGHT ONTO MAIN ST 7.5 KM. TURN RIGHT ONTO MAIN ST 8.0 KM. ENTER ROUNDABOUT ROUNDABOUT 8.5 KM. TAKE THE 2ND LEFT ONTO OSBORN RD 8.5 KM. TURN LEFT ONTO ROAD 8.7 KM. ESHOWE RANK ENTRANCE 8.8 KM. GET ON ROAD AND DRIVE NORTHWEST 8.8 KM. ESHOWE RANK END (S28.89723 E31.46279) 9.2 KM.

114.1 ESHOWE RANK START TO KWA-KHOZA / NGOGO (MFIHLO PRIMARY) 8.6 KM ESHOWE RANK START (S28.89711 E31.46254). GET ON ROAD AND DRIVE SOUTH. ESHOWE RANK EXIT 321 M. TURN RIGHT ONTO MAIN ST 325 M. TURN LEFT ONTO MAIN ST 555 M. TURN LEFT ONTO WINDHAM RD 1.1 KM. TURN RIGHT ONTO RESIDENCY RD 1.2 KM. TURN RIGHT ONTO RESIDENCY ST 1.4 KM. KWA-KHOZA / NGOGO (MFIHLO PRIMARY) (S28.94646 E31.44384) 8.6 KM.

114.2 KWA-KHOZA / NGOGO (MFIHLO PRIMARÝ) TO ESHOWE RANK ÉND VIA HOSPITAL 13.3 KM KWA-KHOZA / NGOGO (MFIHLO PRIMARY) (\$28.94646 E31.44384). GET ON MABHUDLE AND DRIVE NORTH. TURN LEFT ONTO RESIDENCY RD 7.2 KM. TURN LEFT ONTO WINDHAM RD 7.4 KM. TURN RIGHT ONTO MAIN ST 7.5 KM. TURN RIGHT ONTO MAIN ST 8.0 KM. ENTER ROUNDABOUT 8.5 KM. TAKE THE 2ND LEFT ONTO OSBORN RD 8.5 KM. ENTER ROUNDABOUT OSBORN RD 9.5 KM. TAKE THE 1ST LEFT ONTO OSBORN RD 9.5 KM. TURN LEFT ONTO KANGELA ST 9.9 KM. ESHOWE HOSPITAL (\$28.88877 E31.46598) 10.6 KM. TURN LEFT ONTO KANGELA ST 10.6 KM. TURN LEFT ONTO CLARKE ST 10.7 KM. ESHOWE HOSPITAL TURN AROUND 10.8 KM. PERFORM A U-TURN BACK ONTO CLARKE ST 10.8 KM. TURN RIGHT ONTO KANGELA ST 10.8 KM. TURN RIGHT ONTO CHARKE ST 10.8 KM. TURN RIGHT ONTO OSBORN RD 11.6 KM. ENTER ROUNDABOUT OSBORN RD 12.0 KM. TAKE THE 3RD LEFT ONTO OSBORN RD 12.0 KM. TURN RIGHT ONTO ROAD 12.8 KM. ESHOWE RANK ENTRANCE 12.8 KM. GET ON ROAD AND DRIVE NORTHWEST 12.8 KM. ESHOWE RANK END (\$28.89723 E31.46279) 13.3 KM.

201 GINGINDLOVU RANK TO DOKODWENI (TURN DUTY 204 AND 209) 18.4 KM GINGINDLOVU RANK (\$29.03043 E31.58266). GET ON MAIN ST AND DRIVE EAST. TURN RIGHT ONTO R102 716 M. TURN LEFT ONTO [UNPAVED/GRAVEL] 2.4 KM. UNPAVED ROAD8 3.0 KM. GET ON UNPAVED ROAD AND DRIVE SOUTHEAST 3.0 KM. TURN RIGHT ONTO UNPAVED ROAD 6.1 KM. GET ON UNPAVED ROAD AND DRIVE SOUTHWEST 10.9 KM. UNPAVED ROAD14 13.1 KM. GET ON UNPAVED ROAD AND DRIVE EAST 13.1 KM. ROUTE DUTY 204 AND 209 16.2 KM. GET ON UNPAVED ROAD AND DRIVE NORTH 16.2 KM. TURN RIGHT ONTO [UNPAVED/GRAVEL] 17.0 KM. DOKODWENI (TURN DUTY 204 AND 209) (\$29.06866 E31.63230) 18.4 KM.



LGKZNG48-2019-MAR

**REGION: ALL** 

201.1 DOKODWENI (TURN DUTY 204 AND 209) TO GINGINDLOVU RANK 19.4 KM DOKODWENI (TURN DUTY 204 AND 209) (\$29.06866 E31.63230). GET ON [UNPAVED/GRAVEL] AND DRIVE SOUTHWEST. TURN LEFT ONTO UNPAVED ROAD 1.4 KM. ROUTE DUTY 204 AND 209 2.2 KM. GET ON UNPAVED ROAD AND DRIVE SOUTH 2.2 KM. UNPAVED ROAD15 5.6 KM. GET ON UNPAVED ROAD AND DRIVE NORTH 5.6 KM. GET ON UNPAVED ROAD AND DRIVE NORTH 5.6 KM. GET ON UNPAVED ROAD AND DRIVE NORTH 9.8 KM. TURN LEFT ONTO UNPAVED ROAD 12.3 KM. UNPAVED ROAD16 15.6 KM. TURN RIGHT ONTO R102 16.0 KM. TURN LEFT ONTO MCCULLUM ST 17.7 KM. TURN LEFT ONTO COMMERICAL RD 18.2 KM. TURN RIGHT ONTO COMMERICAL RD 18.2 KM. TURN RIGHT ONTO MCCULLUM ST 18.9 KM. GET ON MCCULLUM ST AND DRIVE NORTH 19.0 KM. TURN RIGHT ONTO MAIN ST 19.1 KM. GINGINDLOVU RANK (\$29.03043 E31.58266) 19.4 KM. 202 DOKODWENI (TURN DUTY 202) TO MANDENI 33.8 KM

DOKODWENI (TURN DUTY 202) (S29.07179 E31.64292). GET ON [UNPAVED/GRAVEL] AND DRIVE NORTHWEST. TURN LEFT ONTO [UNPAVED/GRAVEL] 837 M. TURN LEFT ONTO UNPAVED ROAD 3.9 KM. ROUTE DUTY 202 4.0 KM. GET ON UNPAVED ROAD AND DRIVE SOUTH 4.0 KM. TURN LEFT ONTO UNPAVED ROAD 4.4 KM. GET ON UNPAVED ROAD AND DRIVE NORTH 7.8 KM. TURN LEFT ONTO UNPAVED ROAD 10.3 KM. TURN RIGHT ONTO BLUE ST 33.6 KM. MANDENI (S29.10607 E31.41741) 33.8 KM.

202.1 DOKODWENI (TURN DUTY 204 AND 209) TO MANDENI 35.8 KM

DOKODWENI (TURN DUTY 204 AND 209) (S29.06866 E31.63230). GET ON [UNPAVED/GRAVEL] AND DRIVE SOUTHWEST. TURN LEFT ONTO UNPAVED ROAD 1.4 KM. ROUTE DUTY 204 AND 209 2.2 KM. GET ON UNPAVED ROAD AND DRIVE SOUTH 2.2 KM. UNPAVED ROAD14 5.3 KM. GET ON UNPAVED ROAD AND DRIVE WEST 5.3 KM. GET ON UNPAVED ROAD AND DRIVE NORTH 9.8 KM. TURN LEFT ONTO UNPAVED ROAD 12.3 KM. TURN RIGHT ONTO BLUE ST 35.6 KM. MANDENI (S29.10607 E31.41741) 35.8 KM. 203 MANDENI TO DOKODWENI (TURN DUTY 204 AND 209) 35.8 KM

MANDENI (\$29.10607 E31.41741). GET ON BLUE ST AND DRIVE SOUTHEAST. TURN LEFT ONTO WHITE ST 150 M. TURN RIGHT ONTO UNPAVED ROAD 23.5 KM. GET ON UNPAVED ROAD AND DRIVE SOUTHWEST 28.3 KM. UNPAVED ROAD14 30.5 KM. GET ON UNPAVED ROAD AND DRIVE EAST 30.5 KM. ROUTE DUTY 204 AND 209 33.6 KM. GET ON UNPAVED ROAD AND DRIVE NORTH 33.6 KM. TURN RIGHT ONTO [UNPAVED/GRAVEL] 34.4 KM. DOKODWENI (TURN DUTY 204 AND 209) (\$29.06866 E31.63230) 35.8 KM.

203.1 MANDENI TO DOKODWENI (TURN DUTY 202) 33.8 KM

MANDENI (S29.10607 E31.41741). ĞET ON BLUE SŤ AND DRIVE SOUTHEAST. TURN LEFT ONTO WHITE ST 150 M. TURN RIGHT ONTO UNPAVED ROAD 23.5 KM. GET ON UNPAVED ROAD AND DRIVE NORTHEAST 28.3 KM. ROUTE DUTY 202 29.8 KM. GET ON UNPAVED ROAD AND DRIVE NORTH 29.8 KM. TURN RIGHT ONTO R66 29.9 KM. TURN RIGHT ONTO [UNPAVED/GRAVEL] 32.9 KM. DOKODWENI (TURN DUTY 202) (S29.07179 E31.64292) 33.8 KM.

205 MPONDOZI (CATHERINE BOOTH) TO MANDENI 30.0 KM

MPONDOZI (CATHERINE BOOTH) \$28.96629 E31.48563). GET ON UNPAVED ROAD AND DRIVE WEST. TURN RIGHT ONTO UNPAVED ROAD 22 M. TURN LEFT ONTO [UNPAVED/GRAVEL] 37 M. TURN RIGHT ONTO [UNPAVED/GRAVEL] 5.0 KM. [UNPAVED/GRAVEL] 6.3 KM. GET ON [UNPAVED/GRAVEL] AND DRIVE SOUTH 6.3 KM. TURN RIGHT ONTO [UNPAVED/GRAVEL] 12.6 KM. TURN RIGHT ONTO [UNPAVED/GRAVEL] 15.3 KM. TURN RIGHT ONTO BLUE ST 29.9 KM. MANDENI (\$29.10607 E31.41741) 30.0 KM.

205.1 MANDENI TO MPONDOZI (CATHERINE BOOTH) 30.3 KM

MANDENI (S29.10607 E31.41741). GET ON BLUE ST ÁND DRIVE SOUTHEAST. TURN LEFT ONTO WHITE ST 150 M. TURN LEFT ONTO [UNPAVED/GRAVEL] 14.7 KM. TURN LEFT ONTO [UNPAVED/GRAVEL] 17.5 KM. [UNPAVED/GRAVEL] 23.7 KM. GET ON [UNPAVED/GRAVEL] AND DRIVE NORTH 23.7 KM. TURN LEFT ONTO [UNPAVED/GRAVEL] 25.1 KM. TURN RIGHT ONTO UNPAVED ROAD 25.9 KM. GET ON UNPAVED ROAD AND DRIVE WEST 26.1 KM. TURN RIGHT ONTO [UNPAVED/GRAVEL] 26.2 KM. TURN RIGHT ONTO UNPAVED ROAD 30.3 KM. TURN LEFT ONTO UNPAVED ROAD 30.3 KM. TURN LEFT ONTO UNPAVED ROAD 30.3 KM. MPONDOZI (CATHERINE BOOTH) S28.96629 E31.48563) 30.3 KM.

206 MANDENI TO KHANYILE STORE 39.8 KM

MANDENI (\$29.10607 E31.41741). GET ON BLUE ST AND DRIVE SOUTHEAST. TURN LEFT ONTO WHITE ST 150 M. TURN LEFT ONTO R102 19.8 KM. TURN LEFT ONTO MCCULLUM ST 21.5 KM. TURN LEFT ONTO COMMERICAL RD 22.0 KM. TURN RIGHT ONTO COMMERICAL RD 22.2 KM. TURN RIGHT ONTO MCCULLUM ST 22.7 KM. GET ON MCCULLUM ST AND DRIVE NORTH 22.8 KM. TURN RIGHT ONTO MAIN ST 22.9 KM. TURN LEFT ONTO R102 24.0 KM. TURN LEFT ONTO R102 24.1 KM. TURN RIGHT ONTO R102 25.2 KM. GET ON R102 AND DRIVE NORTHEAST 34.4 KM. GET ON R102 AND DRIVE NORTHEAST 34.7 KM. TURN LEFT ONTO ROAD 34.8 KM. GET ON ROAD AND DRIVE NORTHWEST 34.8 KM. TURN LEFT ONTO [UNPAVED/GRAVEL] 34.8 KM. UNPAVED ROAD9 36.8 KM. GET ON UNPAVED ROAD AND DRIVE NORTH 36.8 KM. KHANYILE STORE (\$28.92704 E31.64299) 39.8 KM.

210 MANDENI TO GINGINDLOVU RANK 23.3 KM

MANDENI (S29.10607 E31.41741). GET ON BLUE ST AND DRIVE SOUTHEAST. TURN LEFT ONTO WHITE ST 150 M. TURN LEFT ONTO R102 19.8 KM. TURN LEFT ONTO MCCULLUM ST 21.5 KM. TURN LEFT ONTO COMMERICAL RD 22.0 KM. TURN RIGHT ONTO COMMERICAL RD 22.2 KM. TURN RIGHT ONTO



LGKZNG48-2019-MAR

**REGION: ALL** 

MCCULLUM ST 22.7 KM. GET ON MCCULLUM ST AND DRIVE NORTH 22.8 KM. TURN RIGHT ONTO MAIN ST 22.9 KM. GINGINDLOVU RANK (S29.03043 E31.58266) 23.3 KM.

210.1 OBANJENI TO GINGINDLOVÚ RANK 24.7 KM

OBANJENI (\$28.93130 E31.68591). GET ON D1659 AND DRIVE WEST. PRINCE ZITHUME HIGH SCHOOL 1.2 KM. TURN RIGHT ONTO D1659 3.7 KM. GET ON D1659 AND DRIVE WEST 3.9 KM. D1659 AND UNPAVED ROAD1 4.0 KM. GET ON D1659 AND DRIVE SOUTHEAST 4.8 KM. TURN RIGHT ONTO R102 5.0 KM. GET ON R102 AND DRIVE SOUTHWEST 5.2 KM. TURN RIGHT ONTO ROAD 6.6 KM. TURN LEFT ONTO [UNPAVED/GRAVEL] 6.6 KM. TURN LEFT ONTO UNPAVED ROAD 8.2 KM. UNPAVED ROAD17 12.4 KM. GET ON UNPAVED ROAD AND DRIVE SOUTH 12.4 KM. TURN RIGHT ONTO D1654 12.5 KM. GET ON D1656 AND DRIVE WEST 17.3 KM. TURN LEFT ONTO UNPAVED ROAD 17.4 KM. TURN RIGHT ONTO D134 21.3 KM. TURN LEFT ONTO KUDU RD 21.6 KM. TURN RIGHT ONTO ROAD 22.3 KM. TURN LEFT ONTO MCCULLUM ST 22.6 KM. TURN RIGHT ONTO CHEESEMAN RD 23.0 KM. TURN RIGHT ONTO MAIN ST 23.3 KM. TURN LEFT ONTO COMMERICAL RD 23.4 KM. TURN RIGHT ONTO COMMERICAL RD 23.6 KM. TURN RIGHT ONTO MCCULLUM ST 24.1 KM. GET ON MCCULLUM ST AND DRIVE NORTH 24.2 KM. TURN RIGHT ONTO MAIN ST 24.3 KM. GINGINDLOVU RANK (\$29.03043 E31.58266) 24.7 KM.

210.2 GINGINDLOVU RANK TO OBANJENI 23.2 KM

GINGINDLOVU RANK (\$29.03043 E31.58266). GET ON MAIN ST AND DRIVE EAST. TURN LEFT ONTO CHEESEMAN RD 363 M. TURN LEFT ONTO MCCULLUM ST 587 M. TURN RIGHT ONTO KUDU RD 1.0 KM. ROAD AND OFFER ST AND KUDU RD 1.1 KM. TURN LEFT ONTO NAIKERVIULC 1.3 KM. TURN RIGHT ONTO D134 2.1 KM. TURN LEFT ONTO R66 2.3 KM. KEEP RIGHT ONTO UNPAVED ROAD 5.9 KM. TURN RIGHT ONTO D1656 6.3 KM. GET ON D1656 AND DRIVE EAST 7.4 KM. KEEP LEFT ONTO D1654 8.1 KM. UNPAVED ROAD AND D1654 11.1 KM. TURN LEFT ONTO UNPAVED ROAD 11.1 KM. TURN RIGHT ONTO UNPAVED ROAD 11.4 KM. TURN LEFT ONTO UNPAVED ROAD 17.0 KM. TURN LEFT ONTO UNPAVED ROAD 17.5 KM. TURN LEFT ONTO R102 17.5 KM. GET ON R102 AND DRIVE NORTHEAST 17.8 KM. TURN LEFT ONTO D1659 18.6 KM. KEEP RIGHT ONTO UNPAVED ROAD 18.9 KM. PRINCE ZITHUME HIGH SCHOOL 22.0 KM. OBANJENI (\$28.93130 E31.68591) 23.2 KM.

210.3 GINGINDLOVU RANK TO MANDENI 22.2 KM

GINGINDLOVU RANK (S29.03043 E31.58266). GET ON MAIN ST AND DRIVE EAST. TURN RIGHT ONTO R102 716 M. TURN RIGHT ONTO [UNPAVED/GRAVEL] 2.4 KM. TURN RIGHT ONTO BLUE ST 22.1 KM. MANDENI (S29.10607 E31.41741) 22.2 KM.

210.4 OBANJENI TO GINGINDLOVU RANK 17.9 KM

OBANJENI (\$28.93130 E31.68591). GET ON ROAD AND DRIVE SOUTHEAST. TURN RIGHT ONTO R102 1.9 KM. GET ON R102 AND DRIVE SOUTHWEST 2.2 KM. TURN LEFT ONTO R102 15.0 KM. TURN RIGHT ONTO R102 16.0 KM. TURN RIGHT ONTO MCCULLUM ST 16.2 KM. TURN LEFT ONTO COMMERICAL RD 16.7 KM. TURN RIGHT ONTO COMMERICAL RD 16.8 KM. TURN RIGHT ONTO MCCULLUM ST 17.4 KM. GET ON MCCULLUM ST AND DRIVE NORTH 17.5 KM. TURN RIGHT ONTO MAIN ST 17.6 KM. GINGINDLOVU RANK (\$29.03043 E31.58266) 17.9 KM.

212.1 GINGINDLOVU RANK TO KHANYILE STORE 16.5 KM

GINGINDLOVU RANK (S29.03043 E31.58266). GET ON MAIN ST AND DRIVE EAST. TURN LEFT ONTO R102 716 M. TURN LEFT ONTO R102 862 M. TURN RIGHT ONTO R102 1.9 KM. GET ON R102 AND DRIVE NORTHEAST 11.5 KM. TURN LEFT ONTO ROAD 11.5 KM. TURN LEFT ONTO [UNPAVED/GRAVEL] 11.5 KM. UNPAVED ROAD12 13.1 KM. GET ON UNPAVED ROAD AND DRIVE NORTH 13.1 KM. KHANYILE STORE (S28.92704 E31.64299) 16.5 KM.

212.2 KHANYILE STOŔE TO GINGINDLOVU RANK 17.5 KM

KHANYILE STORE (\$28.92704 E31.64299). GET ON UNPAVED ROAD AND DRIVE SOUTH. UNPAVED ROAD10 2.5 KM. GET ON UNPAVED ROAD AND DRIVE SOUTH 2.5 KM. TURN RIGHT ONTO ROAD 5.0 KM. GET ON ROAD AND DRIVE SOUTHEAST 5.0 KM. TURN RIGHT ONTO R102 5.0 KM. GET ON R102 AND DRIVE SOUTHWEST 5.1 KM. TURN LEFT ONTO R102 14.6 KM. TURN RIGHT ONTO R102 15.6 KM. TURN RIGHT ONTO MCCULLUM ST 15.8 KM. TURN LEFT ONTO COMMERICAL RD 16.3 KM. TURN RIGHT ONTO COMMERICAL RD 16.4 KM. TURN RIGHT ONTO MCCULLUM ST 17.0 KM. GET ON MCCULLUM ST AND DRIVE NORTH 17.1 KM. TURN RIGHT ONTO MAIN ST 17.2 KM. GINGINDLOVU RANK (\$29.03043 E31.58266) 17.5 KM.

212.3 KHANYILE STORE TO MANDENI VIA GINGINDLOVU RANK 39.8 KM

KHANYILE STORE (\$28.92704 E31.64299). GET ON UNPAVED ROAD AND DRIVE SOUTH. UNPAVED ROAD11 3.0 KM. GET ON UNPAVED ROAD AND DRIVE SOUTH 3.0 KM. TURN RIGHT ONTO R102 5.0 KM. TURN LEFT ONTO R102 14.6 KM. TURN RIGHT ONTO R102 15.6 KM. TURN RIGHT ONTO MCCULLUM ST 15.8 KM. TURN LEFT ONTO COMMERICAL RD 16.3 KM. TURN RIGHT ONTO COMMERICAL RD 16.4 KM. TURN RIGHT ONTO MCCULLUM ST 17.0 KM. GET ON MCCULLUM ST AND DRIVE NORTH 17.1 KM. TURN RIGHT ONTO MAIN ST 17.2 KM. GINGINDLOVU RANK (\$29.03043 E31.58266) 17.5 KM. GET ON MAIN ST AND DRIVE EAST 17.5 KM. TURN RIGHT ONTO R102 18.2 KM. TURN RIGHT ONTO [UNPAVED/GRAVEL] 19.9 KM. TURN RIGHT ONTO BLUE ST 39.6 KM. MANDENI (\$29.10607 E31.41741) 39.8 KM. 212.4 MANDENI TO KHANYILE STORE 39.8 KM

MANDENI (S29.10607 E31.41741). GET ON BLUE ST AND DRIVE SOUTHEAST. TURN LEFT ONTO WHITE ST 150 M. TURN LEFT ONTO R102 19.8 KM. TURN LEFT ONTO MCCULLUM ST 21.5 KM. TURN LEFT ONTO



LGKZNG48-2019-MAR

**REGION: ALL** 

COMMERCIAL RD 22.0 KM. TURN RIGHT ONTO COMMERICAL RD 22.2 KM. TURN RIGHT ONTO MCCULLUM ST 22.7 KM. GET ON MCCULLUM ST AND DRIVE NORTH 22.8 KM. TURN RIGHT ONTO MAIN ST 22.9 KM. TURN LEFT ONTO R102 24.0 KM. TURN LEFT ONTO R102 24.1 KM. TURN RIGHT ONTO R102 25.2 KM. GET ON R102 AND DRIVE SOUTHWEST 34.7 KM. TURN RIGHT ONTO UNPAVED ROAD 34.8 KM. TURN LEFT ONTO [UNPAVED/GRAVEL] 34.9 KM. UNPAVED ROAD11 36.8 KM. GET ON UNPAVED ROAD AND DRIVE NORTH 36.8 KM. KHANYILE STORE (S28.92704 E31.64299) 39.8 KM. 214 MOYENI HIGH TO GINGINDLOVU RANK 12.6 KM

MOYENI HIGH (\$28.98027 E31.65312). GET ON UNPAVED ROAD AND DRIVE SOUTH. TURN RIGHT ONTO [UNPAVED/GRAVEL] 364 M. [UNPAVED/GRAVEL] 786 M. GET ON [UNPAVED/GRAVEL] AND DRIVE NORTHWEST 786 M. TURN LEFT ONTO R102 1.9 KM. TURN LEFT ONTO R102 9.7 KM. TURN RIGHT ONTO R102 10.7 KM. TURN RIGHT ONTO MCCULLUM ST 10.9 KM. TURN LEFT ONTO COMMERICAL RD 11.4 KM. TURN RIGHT ONTO COMMERCIAL RD 11.5 KM. TURN RIGHT ONTO MCCULLUM ST 12.1 KM. GET ON MCCULLUM ST AND DRIVE NORTH 12.2 KM. TURN RIGHT ONTO MAIN ST 12.3 KM. GINGINDLOVU RANK (\$29.03043 E31.58266) 12.6 KM.

214.1 GINGINDLOVU RANK TO MOYENI HIGH 27.2 KM

GINGINDLOVU RANK (S29.03043 E31.58266). GET ON MAIN ST AND DRIVE EAST. TURN LEFT ONTO R102 716 M. TURN LEFT ONTO R102 862 M. TURN RIGHT ONTO R102 1.9 KM. TURN LEFT ONTO D1659 13.1 KM. GET ON D1659 AND DRIVE NORTHWEST 13.3 KM. D1659 AND UNPAVED ROAD 13.8 KM. D1659 AND UNPAVED ROAD1 14.1 KM. TURN LEFT ONTO D1659 14.4 KM. PRINCE ZITHUME HIGH SCHOOL 16.9 KM. OBANJENI (S28.93130 E31.68591) 18.1 KM. TURN RIGHT ONTO ROAD 18.1 KM. TURN RIGHT ONTO R102 20.0 KM. GET ON R102 AND DRIVE SOUTHWEST 20.4 KM. GET ON R102 AND DRIVE SOUTHWEST 24.7 KM. TURN LEFT ONTO [UNPAVED/GRAVEL] 25.3 KM. KEEP RIGHT ONTO [UNPAVED/GRAVEL] 25.5 KM. [UNPAVED/GRAVEL] AND UNPAVED ROAD 25.7 KM. TURN LEFT ONTO UNPAVED ROAD 26.8 KM. TURN LEFT ONTO UNPAVED ROAD 27.0 KM. MOYENI HIGH (S28.98027 E31.65312) 27.2 KM.



LGKZNG48-2019-MAR

**REGION: ALL** 

1) **Application Number: APP0108887** 2) Gazette Number: LGKZNG48-2019-MAR **Applicant Address:** 3) Applicant: MF DLADLA 4) ID NO. 7402135487081 P. O. BOX 1035 Association: MOLWENI WYEBANK TAXI ASSOCIATION **PINETOWN** 3610 5) Existing Licence Holder: NOT APPLICABLE 6) **Existing Licence Holder Address: ID NO. NOT APPLICABLE** NOT APPLICABLE 7) Type of application: NEW OPERATING LICENCE 8) Operating Licence Number: LKNKZN0125243 1 X 9-16 (SEATED) + 0 (STANDING) 9) Vehicle Type: MINIBUS TAXI 10) 11) Region: DURBAN WEST 12.1 1. MOLWENI TO PINETOWN. FROM MOLWENI TAXI RANK TURN RIGHT TO INANDA ROAD AND PROCEED PASS WATERFALL TO HILLCREST THEN TURN LEFT TO OLD MAIN ROAD AND LEFT TO M13 PROCEED AND TURN LEFT INTO OLD MAIN ROAD AND TURN RIGHT TO ANDERSON RD. INTO ANDERSON RD. TAXI RANK AND RETURN TO MOLWENI. 12.2 2. MOLWENI TO NEW GERMANY. FROM MOLWENI TAXI RANK TURN RIGHT TO INANDA ROAD PROCEED TURN LEFT OLD MAIN RD. AND TURN LEFT TO M13 AND TURN LEFT TO OLD MAIN ROAD IN PINETOWN AND TURN LEFT TO GLENUGIE RD. AND THEN TURN RIGHT TO LAUTH ROAD AND TURN LEFT TO CROMPTON STREET AND THEN LEFT TO SHEPSTONE RD. TO NEW GERMANY AND TURN AROUND AND RETURN BY THE SAME ROUTE. 12.3 3. MOLWENI TO WESTMEAD. FROM MOLWENI TAXI RANK TURN RIGHT TO INANDA RD. TURN LEFT OLD MAIN ROAD AND TURN LEFT TO M13 TURN RIGHT TO RICHMOND ROAD LEFT TO TRAFFORD ROAD LEFT TO ALEXANDER ROAD, LEFT ALEXANDER ROAD AND RETURN BY THE SAME ROUTE. 12.4 MOLWENI TO HILLCREST. FROM MOLWENI TAXI RANK TURN RIGHT TO INANDA ROAD AND TURN LEFT OLD MAIN ROAD (R103) PROCEED TO A TAXI STOP NEAR BUS TOYOTA AND THEN TURN BACK AT ASHLEY DRIVE TO HILLCREST TAXI RANK AND RETURN TO MOLWENI BY THE SAME ROUTE. 12.5 MOLWENI TO WATERFALL. FROM MOLWENI TAXI RANK, TURN RIGHT TO INANDA ROAD AND TURN LEFT TO LINK RD AND THEN TURN RIGHT TO ROCK ROAD AND THEN TURN RIGHT INTO INANDA ROAD AND DRIVE INTO WATERFALL TAXI RANK AND THEN BACK TO MOLWENI TAXI RANK ALONG THE SAME ROUTE. 12.6 HILL CREST TO PINETOWN. FROM HILLCREST TAXI RANK LEFT INANDA ROAD, LEFT OLD MAIN ROAD, TURN LEFT TO M13 AND TURN LEFT TO OLD MAIN ROAD AND THEN TURN RIGHT TO ANDERSON ROAD AND INTO ANDERSON

FROM MOLWENI TAXI RANK TURN RIGHT TO INANDA ROAD AND TURN LEFT TO LINK ROAD AND TURN RIGHT INTO BRIDLE ROAD AND PROCEED PAST KRANSKLOOF NATURE RESERVE PROCEED ON KLOOF FALLS ROAD INTO CHURCH ROAD TURN RIGHT INTO OLD MAIN ROAD INTO VILLAGE SHOPPING

ROAD TAXI RANK AND RETURN TO HILLCREST TAXI RANK.

12.7

MOLWENI TO KLOOF

CENTRE AND RETURN.



LGKZNG48-2019-MAR

**REGION: ALL** 

#### 12.8 MOLWENI TO DURBAN AND RETURN

FROM MOLWENI TAXI RANK TURN RIGHT TO INANDA ROAD, LEFT OLD MAIN ROAD THEN TURN LEFT INTO M13 AND LEFT INTO N3 AT PARADISE VALLEY AND PROCEED INTO DURBAN, TURN LEFT INTO BEREA ROAD NORTH, INTO OLD DUTCH ROAD, TURN RIGHT INTO MARKET ROAD, RIGHT INTO UNIVERSITY AVENUE, RIGHT TO LANCERS ROAD, RIGHT INTO WILLS ROAD PROCEED INTO THE ALLOCATED TAXI RANK.

RETURN.

FROM WILLS ROAD TAXI RANK, RIGHT INTO WARWICK AVENUE / MARKET ROAD, LEFT INTO WEST STREET, LEFT INTO RUSSEL STREET AND PROCEED DIRECTLY TO THE WESTERN FREEWAY (N3) AND RETURN TO MOLWENI TAXI RANK ALONG THE SAME ROUTE IN THE OPPOSITE DIRECTION.

#### 12.9 WYEBANK TO NEW GERMANY - PINETOWN AND RETURN

FROM WYEBANK TAXI RANK TURN LEFT TO HILLTOP ROAD, AND TURN LEFT INTO CRESCENT THEN TURN RIGHT INTO HILLTOP ROAD, TURN RIGHT INTO WYEBANK ROAD, AND TURN LEFT INTO GLAMIS ROAD, THEN CROSS INTO SANDER ROAD AND TURN LEFT INTO CONVENTRY AVENUE AND LEFT INTO SHEPSTONE ROAD, RIGHT INTO BLASE ROAD AND TURN RIGHT INTO CHELSEA AVENUE AND LEFT INTO ESCOM ROAD, LEFT VALLEY VIEW ROAD, RIGHT INTO LENNER ROAD, LEFT INTO FALCON ROAD, RIGHT INTO OTTO VOLEK ROAD, THEN PROCEED ON STAPLETON ROAD, RIGHT INTO OLD MAIN ROAD, RIGHT INTO ESCOM ROAD, LEFT INTO SUFFERT STREET, RIGHT INTO MASON STREET, RIGHT INTO OPPENHEIMER STREET, LEFT INTO DEVON ROAD RIGHT INTO OPPENHEIMER STREET, RIGHT INTO BEVISS ROAD, LEFT INTO CHERRY ROAD, LEFT INTO HENWOOD ROAD AND TURN AROUND ON HENWOOD ROAD TO REJOIN CHERRY ROAD, LEFT INTO SCOTT ROAD, LEFT INTO MANORS ROAD, LEFT INTO GLENUGIE ROAD, THEN PROCEED ON MOODIE STREET, RIGHT INTO HILL STREET THEN JOIN ANDERSON ROAD AND RANK AT ANDERSON ROAD TAXI RANK AND RETURN TO WYBANK ALONG THE SAME ROUTE.

### 12.10 WYEBANK TO PINETOWN AND RETURN

8.1 FROM WYEBANK TAXI RANK TURN LEFT TO CIRCLE DRIVE, PROCEED AND TURN RIGHT TO ORCHID AVENUE AND TURN LEFT INTO DAISY LANE AND TURN RIGHT INTO ALMOND AVENUE AND RIGHT INTO ALOE AVENUE AND LEFT INTO CHERRY ROAD, AND TURN RIGHT INTO CIRCLE DRIVE AND RIGHT INTO WYEBANK ROAD AND TURN RIGHT INTO THUTHUKA DRIVE AND LEFT INTO WYEBANK ROAD, RIGHT INTO UMUNGA ROAD, LEFT UMUNGA ROAD RIGHT MDONI CRESCENT, LEFT UMUNGA ROAD, RIGHT WYBANK ROAD THEN TURN LEFT INTO GLAMIS ROAD AND TURN RIGHT INTO GORDON PIRRIE CRESCENT AND RIGHT INTO GLAMIS ROAD THEN TURN RIGHT INTO BOSSE STREET AND RIGHT INTO BOHMER ROAD CROSS INTO HIGH STREET, TURN RIGHT INTO CAMPBELL ROAD WHICH BECOMES GLENUGIE ROAD AND TURN RIGHT INTO KINGS ROAD AND LEFT INTO ANDERSON ROAD INTO ANDERSON ROAD TAXI RANK AND RETURN BY THE SAME ROUTE TO WYBANK TAXI RANK.

8.2 FROM WYBANK TAXI RANK TURN LEFT INTO UMUNGA ROAD, THEN TURN RIGHT INTO UMDONI CRESCENT AND TURN LEFT INTO UMUNGA ROAD AND LEFT INTO WYBANK ROAD AND RIGHT INTO THUTHUKA DRIVE AND LEFT INTO WYBANK ROAD, THEN LEFT INTO GLAMIS ROAD, TURN RIGHT INTO BOSSE STREET, RIGHT INTO BOHMER ROAD THEN CROSS INTO HIGH SREET AND RIGHT INTO MANORS ROAD AND RIGHT INTO DOONE ROAD, LEFT INTO BEARE DRIVE, CROSS TO JOIN FAIRVIEW CRESCENT AND RIGHT INTO FERNLEIGH ROAD LEFT INTO TYRONE SPY, RIGHT INTO PADFIELD ROAD AND LEFT INTO MANORS ROAD, TURN RIGHT INTO GLENUGIE ROAD AND TURN RIGHT INTO KINGS ROAD AND LEFT INTO ANDERSON ROAD INTO ANDERSON ROAD TAXI RANK AND RETURN BY THE SAME ROUTE TO WYBANK TAXI RANK.

8.3 FROM WYBANK TAXI RANK TURN RIGHT INTO DAHLIA DRIVE, RIGHT INTO ZAMOKUHLE ROAD AND TURN RIGHT INTO ROCK AND TURN RIGHT INTO WYBANK ROAD, RIGHT INTO MARIEVALE DRIVE AND TURN RIGHT INTO KRANTZVIEW ROAD AND TURN LEFT INTO EDWIN SWALES ROAD AND PROCEED INTO KLOOFLANDS ROAD AND LEFT INTO BUCKINGHAM ROAD AND LEFT INTO EMOLWENI ROAD AND RIGHT INTO DAN PIENAAR ROAD, LEFT INTO DOUGLAS ROAD AND TURN LEFT INTO KLOOF FALLS ROAD AND RIGHT INTO IMPANGELE ROAD, TURN LEFT INTO ABELIA ROAD AND RIGHT INTO CHURCH ROAD, PROCEED TO WILLINGDON AVENUE TURN RIGHT INTO PIONEER ROAD, PROCEED INTO OLD MAIN ROAD, AND TURN LEFT INTO VILLAGE ROAD LEFT INTO M13 AND TURN LEFT INTO OLD MAIN ROAD AND RIGHT INTO ANDERSON ROAD INTO ANDERSON TAXI RANK AND RETURN BY THE SAME ROUTE TO WYBANK TAXI RANK.



LGKZNG48-2019-MAR

**REGION: ALL** 

#### 12.11 9 WYEBANK AND WESTMEAD AND RETURN

FROM WYEBANK TAXI RANK TURN RIGHT INTO FANNIN ROAD, PROCEED TO UMGABABA ROAD AND TURN BACK BY THE SAME ROAD AND TURN RIGHT INTO WYEBANK ROAD, PROCEED TO PIONEER ROAD, TURN LEFT INTO M13 AND RIGHT INTO RICHMOND ROAD, TURN RIGHT TO TRAFFORD ROAD, HILLCLIMB ROAD INTO GOODWOOD ROAD, PROCEED TO P.M.C. GROUP AND RETURN BY THE SAME ROUTE AND TURN RIGHT INTO HILLCLIMB ROAD, TURN LEFT INTO SUKUZA ROAD, TURN RIGHT INTO KYLAMI ROAD, TURN LEFT INTO CIRCUIT ROAD AND TURN LEFT INTO MALCOLM ROAD, TURN RIGHT INTO ALBERT ROAD, TURN LEFT INTO WESTMEAD ROAD AND TURN LEFT INTO RICHMOND ROAD, CROSS INTO OLD MAIN ROAD AND TURN RIGHT INTO ANDERSON ROAD INTO ANDERSON ROAD TAXI RANK AND RETURN TO WYEBANK ALONG THE SAME ROUTE.

#### 12.12 WYEBANK TO DURBAN AND RETURN.

FROM MOLWENI TAXI RANK PROCEED BY WYBANK ROAD, TURN LEFT INTO GLAMIS ROAD, CROSS TO SANDER ROAD, TURN LEFT INTO CONVENTRY AVENUE, TURN RIGHT INTO SHEPSTONE ROAD, TURN LEFT INTO OLD MAIN ROAD, TURN RIGHT INTO STAPLETON ROAD, LEFT INTO M13 JOIN N3 TOWARDS DURBAN, LEFT INTO BEREA ROAD NORTH, PROCEED TO JOIN OLD DUTCH ROAD, RIGHT INTO MARKET ROAD, RIGHT INTO UNIVERSITY AVENUE, RIGHT INTO LANCERS LANE, RIGHT INTO WILLS ROAD AND RANK AT WILLS ROAD TAXI RANK.

RETURN ALONG WARWICK AVENUE/MARKET ROAD,LEFT INTO WEST STREET,LEFT INTO RUSSEL STREET AND PROCEED DIRECTLY INTO WESTERN FREEWAY (N3)AND RETURN TO MOLWENI TAXI RANKALONG THE SAME ROUTE IN THE OPPOSITE DIRECTION.



LGKZNG48-2019-

**REGION: ALL** 

1) Application Number: APP0108892

3) Applicant: T D DLADLA ID NO. 4710175433085

Association: CLERMONT AND KWADABEKA TAXI

OWNERS ASS.

5) Existing Licence Holder: NOT APPLICABLE

**ID NO. NOT APPLICABLE** 

2) Gazette Number: LGKZNG48-2019-MAR

4) Applicant Address: 1586 OFFICE STREET CLERMONT 3602

6) Existing Licence Holder Address:

NOT APPLICABLE

7) Type of application: NEW OPERATING LICENCE

9) Vehicle Type: MINIBUS TAXI

11) Region: DURBAN WEST

8) Operating Licence Number: 1268697

**10)** 1 X 9-16 (SEATED) + 0 (STANDING)

12.1 | CLERMONT TO WESTMEAD

FROM CLERMONT TAXI RANK TURN INTO CLERMONT ROAD JOIN POSSELT ROAD JOIN SHEPSTONE ROAD, TURN RIGHT INTO CROMPTON STREET, TURN RIGHT INTO LAUGHT STREET, TURN LEFT INTO GLENUGIE ROAD, TURN LEFT INTO OLD MAIN ROAD, JOIN RICHMOND ROAD, TURN RIGHT INTO TRAFFORD ROAD JOIN GOODWOOD ROAD, TURN LEFT INTO MAHOGANY ROAD A TO A DESIGNATED TAXI STOP AND RETURN ALONG THE SAME ROUTE TO CLERMONT TAXI RANK.

FROM CLERMONT TAXI RANK TURN RIGHT INTO CLERMONT ROAD JOIN POSSELT ROAD JOIN SHEPSTONE ROAD, TURN RIGHT INTO CROMPTON STREET, TURN RIGHT INTO LAUTH STREET, TURN LEFT INTO GLENUGIE ROAD, TURN RIGHT INTO OLD MAIN ROAD JOIN RICHMOND ROAD, TURN RIGHT INTO TRAFFORD ROAD JOIN HILLCLIMB ROAD TO MONZA TO A DESIGNATED TAXI STOP AND RETURN TO CLERMONT TAXI RANK ALONG THE SAME ROUTE.

FROM CLERMONT TAXI RANK TURN RIGHT INTO CLERMONT ROAD JOIN POSSELT ROAD SHEPSTONE ROAD, TURN RIGHT INTO CROMPTON STREET, TURN RIGHT INTO LAUTH STREET, TURN LEFT INTO GLENUGIE ROAD TURN RIGHT INTO OLD MAIN ROAD JOIN RICHMOND ROAD, TURN RIGHT INTO ALEXANDER ROAD, TURN LEFT TO MALCOLM ROAD, TURN RIGHT INTO CIRCUIT ROAD, TURN RIGHT INTO CLARK ROAD, TURN LEFT INTO ALEXANDER ROAD TO A DESIGNATED TAXI STOP AND RETURN ALONG THE SAME ROUTE TO CLERMONT TAXI RANK.

### 12.2 CONDITIONS

GENERAL CONDITIONS APPLICABLE TO ALL ROUTES:

- 1).PASSENGERS MAY BE PICKED UP AND/OR SET DOWN ONLY AT DESIGNATED TAXI RANKS OR TAXI STOPS, WHICH SHALL EXCLUDE BUS STOPS.
- 2) ON THE INBOUND TRIP TO DURBAN, NO PASSENGERS MAY BE PICKED UPEN ROUTE FROM ENTERING THE N3, UNTIL REACHING UNIVERSITY AVENUE TAXI RANK NO.231
- 3) ON THE TRIP TO MOLWENI WYEBANK, NO PASSENGERS MAY BE SET DOWN UNTIL REACHING M13. 4) ENTRY OR RANKING ON PRIVATE PROPERTY IS NOT PERMITTED WITHOUT THE WRITTEN PERMISSION OF THE LANDLORD, A COPY OF WHICH MUST BE SUPPLIED TO THE BOARD. 5) WITHOUT HAVING ENTERED INTO AN AGREEMENT WITH OTHER OPERATORS ON A COMMON ROUTE, AS CONTEMPLATED BY SECTION 88(2) OF ACT 2000, THE PICKING UP OR SETTING OF
- PASSENGERS ON SUCH AGREEMENT MUST BE SUPPLIED TO THE BOARD.
  6) AT RANKS, WHETHER ON-STREET OR OFF-STREET, ONLY THE TAXIS THAT CAN BE ACCOMADATED IN THE DEMARCATED AREA MAY OCCUPY THE RANK. EXCESS VEHICLES MUST HOLD ELSEWHERE.
  7) RANK PERMITS OR LETTERS OF AUTHORITY MUST BE PRODUCED IN RESPECT OF ALL RANKS IN

MUNICIPAL AREAS, IN PARTICULAR MAJOR TOWNS AND CITIES AND IN PARTICULAR INTER-PROVINCIAL DESTINATIONS.

8) THE ALLOCATION OF ANY ROUTE OR PORTION OF ROUTE IS SUBJECT TO THE CONDITION THAT IT HAS BEEN APPROVED AND ALLOCATED IN GOOD FAITH AND THAT SUCH ROUTE WILL BE INVALID SHOULD IT TRANSPIRE THAT THE ROUTE OR PORTION THERE OF WILL, OR HAS CAUSED CONFLICT DUE TO IT HAVING BEEN APPROVED BASED ON INCORRECT OR FALSE INFORMATION SUPPLIED TO THE BOARD OR AS RESULT OF AN ERROR.IN SUCH INSTANCE THE OPERATING LICENCE MUST BE RETURNED TO THE BOARD FOR CORRECTION.

9) THE VEHICLE MUST BE COVERED BY MOTOR VEHICLE INSURANCE AS WELL AS PERSONAL LIABILITY INSURANCE.



LGKZNG48-2019-MAR

**REGION: ALL** 

#### 12.3 CLERMONT TO DURBAN

FROM CLERMONT TAXI RANK TURN RIGHT INTO CLERMONT ROAD, JOIN POSSELT ROAD, TURN LEFT INTO OTTO VOLEK ROAD JOIN STAPLETON ROAD, TURN RIGHT INTO M13 JOIN N3, WESTERN FREE WAY, TURN RIGHT INTO GREY STREET, TURN LEFT INTO WEST STREET, TURN LEFT INTO ALIWAL STREET, TURN LEFT INTO PINE STREET, TURN RIGHT INTO RUSSELL STREET, TURN LEFT INTO LEOPOLD STREET, JOIN MARKET STREET, UNIVERSITY AVENUE TURN RIGHT INTO RANK NO.231 WARWICK AVENUE AND RETURN WITH WARWICK AVENUE, TURN LEFT INTO CANNONGATE ROAD ONTO N3 OFF RAMP AND USE SAME ROUTE TO CLERMONT TAXI RANK.

#### 12.4 CLERMONT TO PINETOWN

FROM CLERMONT TAXI RANK TURN RIGHT INTO CLERMONT ROAD JOIN POSSELT ROAD JOIN SHEPSTONE ROAD, TURN RIGHT INTO CROMPTON STREET, TURN RIGHT INTO UNION LANE, TURN LEFT INTO GLENUGIE ROAD JOIN MOODIE STREET, TURN RIGHT INTO HILL STREET INTO HILL STREET TAXI RANK.

#### RETURN

FROM HILL STREET TURN LEFT INTO MOODIE STREET JOIN GLENUGIE ROAD, TURN RIGHT INTO LAUTH STREET, TURN LEFT INTO CROMPTON STREET, TURN LEFT INTO SHEPSTONE ROAD JOIN POSSELT ROAD JOIN CLERMONT ROAD TURN RIGHT INTO NORTH ROAD TO CLERMONT TAXI RANK.

### 12.5 DURBAN TO WESTVILLE PRISON

FROM UNIVERSITY AVENUE TAXI RANK INTO WARWICK AVENUE, LEFT INTO CANNONGATE ROAD, INTO WESTERN FREEWAY (N3) LEFT INTO OFF- RAMP TO SPINE ROAD ALONG SPINE ROAD, RIGHT INTO SPINE ROAD EXT. LEADING TO THE WESTVILLE PRISON. FROM WESTVILLE PRISON TURN LEFT INTO SPINE ROAD, TURN TO N3, JOIN WESTERN FREE WAY, TURN RIGHT TO MARKET STREET, UNIVERSITY AVENUE TURN RIGHT TO RANK NO.231 WARWICK AVENUE.

### 12.6 DURBAN TO PINETOWN

FROM RANK NO. 231 TAKING CANNONGATE ROAD OFF-RAMP, JOIN N3, TO JOIN M13 TO JOIN UNDERWOOD ROAD TURN INTO CAVERSHAME TURN LEFT INTO RAILWAY STREET TURN LEFT INTO HILL STREET AND INTO HILL STREET TAXI RANK AND RETURN ALONG THE SAME ROUTE IN REVERSE

#### 12.7 DURBAN TO NQUTU

FROM UNIVERSITY PARK TAXI RANK NO. 233 IN DURBAN, TURN RIGHT TO WILLS ROAD, TURN LEFT TO WARWICK AVENUE, TURN LEFT TO CANNONGATE ROAD, RIGHT N3, RIGHT TO N2 STANGER, OFF RAMP TO DOKODWENI ON R66, TURN LEFT TO MELMOTH ON R34, TURN LEFT TO R68 TO BABANANGO, PROCEED TO NQUTU, OFFLOAD AT NQUTU TAXI RANK AND RETURN TO

### OUTBOUND

RETURN TO DURBAN, PASS MELMOTH AND ESHOWE, DROPPING OFF PASSENGERS, PROCEED ON R66 TOWARDS DOKODWENI, TURN RIGHT TO R102, PASS MANDENI, STANGER, MAY DROP OFF PASSENGERS, BACK TO R66, TURN RIGHT TO N2, PROCEED AND TURN LEFT P445, RIGHT M4, PASS BALLITO TOWARDS DURBAN NORTH, GO THROUGH M4 TO STANGER STREET INTO PRINCE ALFRED STREET, TURN RIGHT TO ORDINANCE ROAD, PROCEED TO LEOPOLD STREET, TURN LEFT TO MARKET ROAD, RIGHT INTO A SERVICE ROAD, BEHIND ENGLISH MARKET, RIGHT AGAIN INTO A SERVICE ROAD INTO UNIVERSITY AVENUE, TURN RIGHT INTO UNIVERSITY PARK TAXI RANK IN DURBAN

#### 12.8 CLERMONT TO DURBAN

FROM CLERMONT TAXI RANK TURN RIGHT INTO CLERMONT ROAD TURN LEFT INTO OTTO VOLEK ROAD JOIN STAPLETON ROAD, TURN RIGHT INTO M13 JOIN N3, WESTERN FREE WAY TURN RIGHT INTO GREY STREET TURN LEFT INTO WEST STREET TURN LEFT INTO ALIWAL STREET TURN LEFT INTO PINE STREET, TURN RIGHT INTO RUSSEL STREET, TURN LEFT INTO LEOPOLD, JOIN MARKET STREET, UNIVERSITY AVENUE TURN RIGHT INTO RANK NO. 231 WARWICK AVENUE AND RETURN WITH WARWICK AVENUE TURN LEFT INTO CANNONGATE ROAD INTO N3 OFF RAMP AND USE SAME ROUTE TO CLERMONT TAXI RANK.



LGKZNG48-2019-MAR

**REGION: ALL** 

#### 12.9 CLERMONT TO WESTMEAD

FROM CLERMONT TAXI RANK TURN RIGHT INTO CLERMONT ROAD JOIN POSSELT ROAD SHEPSTONE ROAD, TURN RIGHT INTO CROMPTON STREET TURN RIGHT INTO LAUGHT STREET TURN LEFT INTO GLENÚGIE ROAD, TURN LEFT INTO OLD MAIN ROAD, JOIN RICHMOND ROAD, TURN RIGHT INTO TRAFFORD ROAD JOIN GOODWOOD ROAD, TURN LEFT INTO MAHOGANY ROAD A TO A DESIGNATED TAXI STOP AND RETURN ALONG THE SAME ROUTE TO CLERMONT TAXI RANK. (II)CLERMONT TO WESTMEAD/ METROFILE AND RETURN FROM CLERMONT TAXI RANK TURN RIGHT INTO CLERMONT ROAD JOIN POSSELT ROAD JOIN SHEPSTONE ROAD TURN RIGHT INTO CROMPTON STREET TURN RIGHT INTO LAUGHT STREET TURN LEFT INTO GLENUGIE ROAD TURN RIGHT INTO OLD MAIN ROAD JOIN RICHMOND ROAD TURN RIGHT INTO TRAFFORD ROAD JOIN HILLCLIMB ROAD TO MONZA ROAD TO A DESIGNATED TAXI STOP AND RETURN TO CLERMONT TAXI RANK ALONG THE SAME ROUTE. (III) CLERMONT TO WESTMEAD/BAKERY AND RETURN FROM CLERMONT TAXI RANK TURN RIGHT INTO CLERMONT ROAD JOIN POSSELT ROAD JOIN SHEPSTONE ROAD TURN RIGHT INTO CROMPTON STREET TURN RIGHT INTO LAUGHT STREET TURN LEFT INTO GLENUGIE ROAD TURN RIGHT INTO OLD MAIN ROAD JOIN RICHMOND ROAD TURN RIGHT INTO ALEXANDER ROAD TURN LEFT TO MALCOLM ROAD TURN RIGHT INTO CIRCUIT ROAD TURN RIGHT INTO CLARK ROAD TURN LEFT INTO ALEXANDER ROAD TO A DESIGNATED TAXI STOP AND RETURN ALONG THE SAME ROUTE TO CLERMONT TAXI RANK.

#### 12.10 CLERMONT TO PINETOWN

FROM CLERMONT TAXI RANK TURN RIGHT INTO CLERMONT ROAD JOIN POSSELT ROAD JOIN SHEPSTONE ROAD, TURN RIGHT INTO CROMPTON STREET, TURN RIGHT INTO UNION LANE, TURN LEFT INTO GLENUGIE ROAD JOIN MOODIE, TURN RIGHT INTO HILL STREET INTO HILL STREET TAXI RANK AND RETURN WITH HILL STREET TURN LEFT INTO MOODIE STREET JOIN GLENUGIE ROAD TURN RIGHT INTO LAUGHT STREET, TURN LEFT INTO CROMPTON STREET, TURN LEFT INTO SHEPSTONE ROAD JOIN POLSSELT ROAD CLERMONT ROAD JOIN CLERMONT ROAD TURN RIGHT INTO NORTH TO CLERMONT TAXI RANK.

### 12.11 KWADABEKA TO DURBAN

FROM KWADABEKA A TAXI RANK, PASSING KK HOSTEL TURN LEFT INTO NORTH ROAD, TURN RIGHT INTO 3RD AVENUE JOIN DINKELMAN ROAD, JOINING OTTO VOLEK ROAD, JOIN STAPLETON ROAD, JOIN M13, JOIN N3 TURN RIGHT INTO WESTERN FREEWAY, TURN RIGHT INTO GREY STREET TURN LEFT INTO WEST STREET, TURN LEFT INTO ALIWAL STREET, TURN LEFT INTO PINE STREET, TURN RIGHT INTO RUSSEL STREET, TURN LEFT INTO LEOPOLD STREET, TO CITY MARKET, UNIVERSITY AVENUE TURN RIGHT INTO RANK NO. 231 WARWICK AVENUE AND RETURN WITH WARWICK AVENUE TURN LEFT INTO CANNONGATE ROAD ALONG N3 OFF RAMP AND USING THE SAME ROUTE IN THE OPPOSITE DIRECTION AND PROCEED TO KWA-DABEKA "A" TAXI RANK.

### 12.12 KWADABEKA A TO DURBAN

FROM KWADABEKA A TAXI RANK, PASSING KK HOSTEL TURN LEFT INTO NORTH ROAD, TURN RIGHT INTO 3RD AVENUE JOIN DINKELMAN ROAD, JOINING OTTO VOLEK ROAD, JOIN STAPLETON ROAD, JOIN M13, JOIN N3 TURN RIGHT INTO WESTERN FREEWAY, TURN RIGHT INTO GREY STREET TURN LEFT INTO WEST STREET, TURN LEFT INTO ALIWAL STREET, TURN LEFT INTO PINE STREET, TURN RIGHT INTO RUSSEL STREET, TURN LEFT INTO LEOPOLD STREET, TO CITY MARKET, UNIVERSITY AVENUE TURN RIGHT INTO RANK NO. 231 WARWICK AVENUE AND RETURN WITH WARWICK AVENUE TURN LEFT INTO CANNONGATE ROAD ALONG N3 OFF RAMP AND USING THE SAME ROUTE IN THE OPPOSITE DIRECTION AND PROCEED TO KWA-DABEKA "A" TAXI RANK.

#### 12.13 KWADABEKA D TO DURBAN

FROM KWA-DABEKA D TAXI RANK, PASSING KWA-DABEKA CLINIC TURN RIGHT INTO NORTH ROAD TURN RIGHT INTO 3RD AVENUE JOIN DINKELMAN ROAD, JOIN OTTO VOLEK ROAD JOIN STAPLETON ROAD, TURN LEFT TO M13 JOIN WESTERN FREE WAY, TURN RIGHT INTO GREY STREET TURN LEFT INTO WEST STREET TURN LEFT INTO ALIWAL STREET TURN LEFT INTO PINE STREET, TURN RIGHT INTO RUSSEL STREET TURN LEFT INTO LEOPOLD STREET TURN RIGHT INTO CITY MARKET UNIVERSITY AVENUE TURN RIGHT INTO RANK NO.231 WARWICK AVENUE AND RETURN WITH WARWICK AVENUE TURN LEFT INTO CANNONGATE ROAD ALONG N3 OFF RAMP AND USING THE SAME ROUTE IN THE OPPOSITE DIRECTION AND PROCEED TO KWA-DABEKA "D" TAXI RANK.



LGKZNG48-2019-MAR

**REGION: ALL** 

## 12.14 KWADABEKA KK HOSTEL TO DURBAN

FROM KK TAXI RANK TURN LEFT INTO NORTH ROAD TURN RIGHT INTO 12TH STREET JOIN DINKELMAN ROAD OTTO VOLEK ROAD JOIN STAPLETON ROAD TURN RIGHT INTO M13 JOIN N3 TURN RIGHT INTO WESTERN FREEWAY, TURN RIGHT INTO GREY STREET TURN LEFT INTO WEST STREET TURN LEFT INTO ALIWAY STREET TURN LEFT INTO PINE STREET, TURN RIGHT INTO RUSSEL STREET, TURN LEFT INTO LEOPOLD STREET, TO CITY MARKET, UNIVERSITY AVENUE TURN RIGHT INTO RANK NO.231/WARWICK AVENUE AND RETURN AND RETURN WITH WARWICK AVENUE TURNING LEFT INTO CANNONGATE ROAD ALONG N3 OFF RAMP AND USING THE SAME ROUTE PROCEEDING TO KK HOSTEL TAXI RANK.

#### 12.15 KWADABEKA D TO DURBAN

FROM KWADABEKA D TAXI RANK, PASSING KWADABEKA CLINIC TURN RIGHT INTO NORTH ROAD, TURN RIGHT INTO 3RD AVENUE, JOIN DINKLEMAN ROAD, JOIN OTTO VOLEK ROAD, JOIN STAPLETON ROAD, TURN LEFT TO M13, JOIN N3, WESTERN FREE WAY, TURN RIGHT INTO GREY STREET, TURN LEFT INTO WEST STREET, TURN LEFT INTO ALIWAL STREET, TURN LEFT INTO PINE STREET, TURN RIGHT INTO RUSSEL STREET, TURN LEFT INTO LEOPOLD STREET, TURN RIGHT INTO CITY MARKET, UNIVERSITY AVENUE, TURN RIGHT INTO RANK NO. 231 WARWICK AVENUE AND RETURN WITH WARWICK AVENUE, TURN LEFT INTO CANNONGATE ROAD ALONG N3 OFF RAMP AND USING THE SAME ROUTE IN THE OPPOSITE DIRECTION AND PROCEED TO KWADABEKA D TAXI RANK.

#### 12.16 KK HOSTEL TO DURBAN

FROM KK TAXI RANK TURN LEFT INTO NORTH ROAD, TURN RIGHT INTO 12TH STREET JOIN DINKELMAN ROAD JOIN OTTO VOLEK ROAD, JOIN STAPLETON ROAD, TURN RIGHT INTO M13 JOIN N3, TURN RIGHT INTO WESTERN FREEWAY, TURN RIGHT INTO GREY STREET, TURN LEFT INTO WEST STREET, TURN LEFT INTO AILWAL STREET, TURN LEFT INTO PINE STREET, TURN RIGHT INTO RUSSEL STREET, TURN LEFT INTO LEOPOLD STREET, TO CITY MARKET, UNIVERSITY AVENUE, TURN RIGHT INTO RANK NO. 231/ WARWICK AVENUE AND RETURN WITH WARWICK AVENUE TURNING LEFT INTO CANNONGATE ROAD ALONG N3 OFF RAMP AND USING THE SAME ROUTE PROCEEDING TO KK HOSTEL TAXI RANK.

## 12.17 KWADABEKA KK TO WESTMEAD

FROM KK TAXI RANK TURN LEFT INTO NORTH ROAD, TURN RIGHT INTO 12TH STREET, JOIN DINKELMAN ROAD TURN RIGHT INTO SHEPSTONE ROAD TURN LEFT INTO CROMPTON STREET TURN RIGHT INTO LAUTH STREET TURN LEFT INTO GLENUGIE ROAD TURN RIGHT INTO OLD MAIN ROAD, RICHMOND ROAD TURN RIGHT INTO TRAFFORD STREET JOIN GOODWOOD ROAD TURN LEFT INTO MAHOGANY ROAD TO A DESIGNATED TAXI STOP AND RETURN ALONG THE SAME ROUTE TO KK TAXI RANK. (11) KK TO WESTMEAD / METROFILE FROM KK TAXI RANK TURN LEFT INTO NORTH ROAD TURN RIGHT INTO 12TH STREET JOIN DINKELMAN ROAD TURN RIGHT INTO SHEPSTONE ROAD TURN RIGHT INTO CROMPTON STREET TURN RIGHT INTO LAUGHT STREET TURN LEFT INTO GLENUGIE ROAD TURN RIGHT INTO OLD MAIN ROAD RICHMOND ROAD TURN RIGHT INTO TRAFFORD STREET JOIN HILLCLIMB ROAD TO MONZA ROAD TO A DESIGNATED TAXI STOP AND RETURN ALONG THE SAME ROUTE TO KK TAXI RANK. (111) KK TO WESTMEAD / BAKERYFROM KK TAXI RANK TURN LEFT INTO NORTH ROAD. TURN RIGHT INTO 3RD AVENUE JOIN DINKELMAN ROAD TURN RIGHT INTO SHEPSTONE ROAD TURN RIGHT INTO CROMPTON STREET TURN RIGHT INTO LAUGHT ROAD, TURN LEFT INTO GLENUGIE ROAD, TURN RIGHT INTO OLD MAIN ROAD RICHMOND ROAD TURN RIGHT INTO ALEXANDE ROAD. TURN LEFT INTO MALCOM ROAD TURN RIGHT INTO CIRCUIT ROAD TURN RIGHT INTO CLARK ROAD TURN LEFT INTO ALEXANDER ROAD TO A DESIGNATED TAXI STOP AND RETURN ALONG THE SAME ROUTE TO KK TAXI RANK.

## 12.18 KWADABEKA TO PINETOWN

FROM KWADABEKA A TAXI RANK, PASSING KK HOSTEL TURN LEFT INTO NORTH ROAD, TURN LEFT INTO 3RD AVENUE, JOINING DINKELMAN ROAD, TURN RIGHT INTO SHEPSTONE ROAD, TURN RIGHT INTO CROMPTON STREET, TURN RIGHT INTO UNION LANE, TURN LEFT INTO GLENUGIE ROAD JOINING MOODIE STREET, TURN LEFT INTO HILL STREET, INTO HILL STREET TAXI RANK AND RETURN WITH HILL STREET, TURN LEFT INTO MOODIE STREET JOIN STREET JOIN GLENUGIE ROAD TURN RIGHT INTO LAUTH STREET, TURN LEFT INTO CROMPTON STREET, TURN LEFT INTO SHEPSTONE ROAD TURN RIGHT INTO DINKELMAN ROAD TURN LEFT INTO NORTH ROAD, AND PROCEED TO KWA-DABEKA "A" TAXI RANK.



LGKZNG48-2019-MAR

**REGION: ALL** 

## 12.19 KWADABEKA TO PINETOWN

FROM KWA-DABEKA D TAXI RANK. PASSING KWA-DABEKA CLINIC TURN RIGHT INTO NORTH ROAD, TURN RIGHT INTO 3RD AVENUE JOIN DINKELMAN ROAD, TURN RIGHT INTO SHEPSTONE ROAD, TURN RIGHT CROMPTON STREET, TURN RIGHT INTO UNION LANE, TURN LEFT INTO GLENUGIE ROAD JOIN MOODIE STREET, TURN RIGHT INTO HILL STREET, INTO HILL TAXI RANK AND RETURN WITH HILL STREET, TURN LEFT INTO MOODIE STREET JOIN GLENUGIE ROAD, TURN RIGHT INTO LAUTH STREET, TURN LEFT INTO CROMPTON STREET, TURN LEFT INTO SHEPTONE ROAD, TURN RIGHT INTO DINKELMAN ROAD, TURN LEFT INTO 1ST AVENUE LEFT INTO NORTH ROAD AND PROCEED TO KWADABEKA "D" TAXI RANK.

#### 12.20 KWADABEKA KK HOSTEL TO PINETOWN

FROM KK RANK TURN LEFT INTO NORTH ROAD TURN RIGHT INTO 12TH STREET JOIN DINKELMAN ROAD TURN RIGHT INTO SHEPSTONE ROAD TURN RIGHT INTO CROMPTON STREET TURN RIGHT INTO UNION LANE TURN LEFT INTO GLENUGIE ROAD JOIN MOODIE STREET TURN LEFT INTO HILL STREET INTO HILL STREET TURN LEFT INTO MOODIE STREET JOIN GLENUGIE ROAD TURN RIGHT INTO LAUTH STREET TURN LEFT INTO CROMPTON STREET TURN LEFT INTO SHEPSTONE ROAD TURN RIGHT INTO DUNKELMAN ROAD TURN RIGHT INTO 1ST AVENUE TURN LEFT INTO NORTH ROAD TURN RIGHT INTO AND INTO KK TAXI RANK.

#### 12.21 KWADABEKA A TO PINETOWN

FROM KWADABEKA A TAXI RANK, PASSING KK HOSTEL TURN LEFT INTO NORTH ROAD, TURN LEFT INTO 3RD AVENUE JOINING DINKELMAN ROAD, TURN RIGHT INTO SHEPSTONE ROAD, TURN RIGHT INTO CROMPTON STREET, TURN RIGHT INTO UNION LANE, TURN LEFT INTO GLENUGIE ROAD JOINING MOODIE STREET, TURN LEFT INTO HILL STREET, INTO HILL STREET TAXI RANK AND RETURN WITH HILL STREET, TURN LEFT INTO MOODIE STREET JOIN GLENUGIE ROAD TURN RIGHT INTO LAUTH STREET, TURN LEFT INTO CROMPTON STREET, TURN LEFT INTO SHEPSTONE ROAD TURN RIGHT INTO DINKELMAN ROAD TURN LEFT INTO NORTH ROAD, AND PROCEED TO KWA-DABEKA A TAXI RANK.

## 12.22 KWADABEKA D TO PINETOWN

FROM KWA DABEKA, D TAXI RANK, PASSING KWA- DABEKA CLINIC TURN RIGHT INTO NORTH ROAD, TURN RIGHT INTO 3RD AVENUE JOIN DINKELMAN ROAD, TURN RIGHT INTO SHEPSTONE ROAD, TURN RIGHT INTO CROMPTON STREET, TURN RIGHT INTO UNION LANE, TURN LEFT INTO GLENUGIE ROAD JOIN MOODIE STREET, TURN RIGHT INTO HILL STREET, INTO HILL TAXI RANK AND RETURN WITH HILL STREET, TURN LEFT INTO MOODIE STREET JOIN GLENUGIE ROAD, TURN RIGHT INTO LAUTH STREET, TURN LEFT INTO CROMPTON STREET, TURN LEFT INTO SHEPSTONE ROAD, TURN RIGHT INTO DINKELMAN ROAD, TURN LEFT INTO 1ST AVENUE, LEFT INTO NORTH ROAD AND PROCEED TO KWA DABEKA "D" TAXI RANK.

## 12.23 KK HOSTEL TO PINETOWN

FROM KK RANK TURN LEFT INTO NORTH ROAD, TURN RIGHT INTO 12TH STREET, JOIN DINKELMAN ROAD, TURN RIGHT INTO SHEPSTONE ROAD, TURN RIGHT INTO CROMPTON STREET, TURN RIGHT INTO UNION LANE, TURN LEFT INTO GLENUGIE ROAD, JOIN MOODIE STREET, TURN LEFT INTO HILL STREET INTO HILL STREET TAXI RANK AND RETURN WITH HILL STREET, TURN LEFT INTO MOODIE STREET, JOIN GLENUGIE ROAD, TURN RIGHT INTO LAUTH STREET, TURN LEFT INTO CROMPTON STREET, TURN LEFT INTO SHEPSTONE ROAD, TURN RIGHT INTO DINKELMAN ROAD, TURN RIGHT INTO 1ST AVENUE, TURN LEFT INTO NORTH ROAD, TURN RIGHT INTO AND INTO KK TAXI RANK.



LGKZNG48-2019-MAR

**REGION: ALL** 

## 12.24 KK HOSTEL TO WESTMEAD

FROM KK TAXI RANK TURN LEFT INTO NORTH ROAD, TURN RIGHT INTO 12TH STREET, JOIN DINKELMAN ROAD, TURN RIGHT INTO SHEPSTONE ROAD, TURN LEFT INTO CROMPTON STREET, TURN RIGHT INTO LAUTH STREET, TURN LEFT INTO GLENUGIE ROAD, TURN RIGHT INTO OLD MAIN ROAD, RICHMOND ROAD, TURN RIGHT INTO TRAFFORD STREET, JOIN GOODWOOD ROAD, TURN LEFT INTO MAHOGANY ROAD TO A DESIGNATED TAXI STOP AND RETURN ALONG THE SAME ROUTE TO KK TAXI RANK.

FROM KK TAXI RANK TURN LEFT INTO NORTH ROAD, TURN RIGHT INTO 12TH STREET JOIN DINKEL MAN

ROAD, TURN RIGHT INTO SHEPSTONE ROAD, TURN RIGHT INTO CROMPTON STREET, TURN RIGHT INTO LAUGHT STREET, TURN LEFT INTO GLENUGIE ROAD, TURN RIGHT INTO OLD MAIN ROAD, RICHMOND ROAD, TURN RIGHT INTO TRAFFORD STREET JOIN HILLCLIMB ROAD, TO MONZA ROAD TO A DESIGNATED TAXI STOP, AND RETURN ALONG THE SAME ROUTE TO KK TAXI RANK.

FROM KK TAXI RANK TURN LEFT INTO NORTH ROAD, TURN RIGHT INTO 3RD AVENUE JOIN DINKELMAN

ROAD, TURN RIGHT INTO SHEPSTONE ROAD, TURN RIGHT INTO CROMPTON STREET, TURN RIGHT INTO LAUGHT ROAD, TURN LEFT INTO GLENUGIE ROAD, TURN RIGHT INTO OLD MAIN ROAD, RICHMOND ROAD, TURN RIGHT INTO ALEXANDER ROAD, TURN LEFT INTO MALCOM ROAD, TURN RIGHT INTO CIRCUIT ROAD, TURN RIGHT INTO CLARK ROAD, TURN LEFT UNTO ALEXANDER ROAD TO A DESIGNATED TAXI STOP, AND RETURN ALONG THE SAME ROUTE TO KK TAXI RANK.

#### 12.25 CHARTER SERVICE

FROM CLERMONT TAXI RANK WITHIN THE PROVINCE OF KZN ONLY.NO PICKING OR SETTING DOWN OF PASSENGERS EN ROUTE.

## 12.26 EMTSHEBHENI PICK UP POINTS.

PICK UP POINT ONE.

FROM EMTSHEBHENI TAXI RANK ON M25 PROCEED TO P138 LEFT TO KING BHEKUZULU ROAD, PROCEED TO NAMIBIA FROM NAMIBIA BACK TO BHEKUZULU ROAD, JOIN P138, TURN RIGHT TO M25 AND BACK EMTSHEBHENI TAXI RANK.

PICK UP POINT TWO.

FROM EMTSHEBHENI TAXI RANK ON M25,STRAIGHT TO P138, LEFT TO DALMENY MAIN ROAD UNTIL EMEPHINI DAM, FROM EMEPHINI DAM BACK TO DALMENY MAIN ROAD TURN RIGHT TO P138 JOIN M25 BACK TO EMTSHEBHENI TAXI RANK.

PICK UP POINT THREE.

FROM EMTSHEBHENI TAXI RANK ON M25, STRAIGHT TO P138 TURNING AT THE INTERSECTION P138 AND MOLWENI ROAD AT GWALA'S HOUSE BACK TO P138 JOIN M25 BACK TO EMTSHEBHENI TAXI RANK.



LGKZNG48-2019-MAR

**REGION: ALL** 

1) **Application Number: APP0108937** 

3) Applicant: G B R BOSWELL ID NO. 8012175122081

**Association: AUSWENT TAXI ASSOCIATION** 

**Existing Licence Holder: VW TISSONG** 

ID NO. 5108225139084

2) Gazette Number: LGKZNG48-2019-MAR

4) Applicant Address: 79 ASSEGAI CRESCENY WENTWORTH 4052

6) **Existing Licence Holder Address:** 

79 ASSEGAI CRESCENY WENTWORTH

Type of application: DECEASED TRANSFER AND NEW 7)

OPERATING LICENCE AND CONVERSION

9) Vehicle Type: MINIBUS TAXI Operating Licence Number: 1310550

10) 1 X 9-16 (SEATED) + 0 (STANDING)

11) Region: DURBAN CENTRAL

12.1 WENTWORTH TO DURBAN METRO

FORWARD JOURNEY - WENTWORTH TO CITY

FROM WENTWORTH STARTING POINT TO RANK 53B IN DURBAN INTO ST. GERAN GROVE, RIGHT INTO TREASURE BEACH ROAD, LEFT INTO IPANEMA AVENUE, LEFT INTO OCEANDALE ROAD, RIGHT INTO TREASURE BEACH ROAD, RIGHT INTO MARINE DRIVE, LEFT INTO NERISSA ROAD, LEFT INTO HIGHBURY ROAD, INTO QUALITY STREET, LEFT INTO OGLE ROAD, RIGHT INTO RETREAT STREET, LEFT INTO ALABAMA ROAD, RIGHT INTO TARA ROAD, RIGHT INTO AMOORA ROAD, RIGHT INTO CYCAS ROAD, RIGHT INTO WHITEHEAD ROAD, LEFT INTO WIEST ROAD, LEFT INTO CROTON ROAD, RIGHT INTO AMOORA ROAD. INTO OLIVE GROVE, RIGHT INTO IXORA ROAD, RIGHT INTO ARALIA CRESCENT. INTO VICTOR LAWLER ROAD, LEFT INTO AUSTERVILLE DRIVE, INTO CHAMBERLAIN ROAD, LEFT INTO BLUFF ROAD, LEFT INTO SAGE ROAD, LEFT INTO MILNER STREET, LEFT INTO BALFOUR ROAD, INTO JACOBS ROAD, INTO BLAMEY ROAD, RIGHT INTO THE ON-RAMP TO THE SOUTHERN FREEWAY (M4), ALONG THE SOUTHERN FREEWAY, LEFT INTO THE OFF-RAMP TO MOORE ROAD, ALONG MOORE ROAD, RIGHT INTO WARWICK AVENUE - INTO RANK 53B IN WARWICK AVENUE. OR

1.1. RIGHT INTO ALICE STREET, RIGHT INTO GREY STREET, LEFT INTO COMMERCIAL ROAD, LEFT INTO FIELD STREET, RIGHT INTO PRINCE EDWARD STREET, RIGHT INTO SOLDIERS WAY AND PROCEED TO RANK 53B IN SOLDIERS-WAY.



LGKZNG48-2019-MAR

**REGION: ALL** 

## 12.2 CITY TO WENTWORTH

RETURN JOURNEY FROM EACH RANK - CITY TO WENTWORTH 2.1 RETURN ROUTE NO.1.

FROM RANK NO.53B IN SOLDIERS WAY TO WENTWORTH ALONG SOLDIERS WAY, INTO GARDINER STREET, RIGHT INTO VICTORIA EMBANKMENT, INTO THE ON-RAMP TO THE SOUTHERN FREEWAY (M4), ALONG THE SOUTHERN FREEWAY, LEFT INTO JACOBS OFF-RAMP, LEFT INTO QUALITY STREET, RIGHT INTO AUSTERVILLE DRIVE, LEFT INTO VICTOR LAWLER ROAD, INTO ARALIA CRESCENT, LEFT INTO IXORA ROAD, LEFT INTO OLIVE GROVE, INTO AMOORA ROAD, LEFT INTO CROTON ROAD, RIGHT INTO WIEST ROAD, RIGHT INTO WHITEHEAD ROAD, LEFT INTO CYCAS ROAD, LEFT INTO AMOORA ROAD, LEFT INTO TARA ROAD, LEFT INTO ALABAMA ROAD, RIGHT INTO RETREAT STREET, LEFT INTO OGLE ROAD, RIGHT INTO QUALITY STREET, INTO HIGHBURY ROAD, RIGHT INTO NERRISA ROAD, RIGHT INTO MARINE DRIVE, LEFT INTO TREASURE BEACH ROAD, LEFT INTO OCEANDALE ROAD, RIGHT INTO IPANEMA AVENUE, RIGHT INTO TREASURE BEACH ROAD, LEFT INTO ST. GERAN GROVE, TO THE END POINT AT HAWAII PLACE.

RETURN ROUTE NO.2.

FROM RANK NO.53B IN WARWICK AVENUE TO WENTWORTH INTO MARKET LINK ROAD, RIGHT INTO MARKET ROAD, INTO WILLIAMS ROAD, LEFT INTO MOORE ROAD, INTO THE ON-RAMP TO THE SOUTHERN FREEWAY (M4), ALONG THE SOUTHERN FREEWAY, LEFT INTO CLAIRWOOD/JACOBS OFF-RAMP, ALONG JACOBS ROAD, INTO BALFOUR ROAD, LEFT INTO PHILLIP FRAME STREET, INTO HIME STREET, LEFT INTO LAWLEY STREET, RIGHT INTO QUALITY STREET, RIGHT INTO AUSTERVILLE DRIVE, LEFT INTO VICTOR LAWLER ROAD, INTO ARALIA CRESCENT, LEFT INTO IXORA ROAD, LEFT INTO OLIVE GROVE, INTO AMOORA ROAD, LEFT INTO CROTON ROAD, RIGHT INTO WIEST ROAD, RIGHT INTO WHITEHEAD ROAD, LEFT INTO CYCAS ROAD, LEFT INTO AMOORA ROAD, LEFT INTO TARA ROAD, LEFT INTO ALABAMA ROAD, RIGHT INTO RETREAT STREET, LEFT INTO OGLE ROAD, RIGHT INTO QUALITY STREET, INTO HIGHBURY ROAD, RIGHT INTO NERRISA ROAD, RIGHT INTO MARINE DRIVE, LEFT INTO TREASURE BEACH ROAD, LEFT INTO OCEANDALE ROAD, RIGHT INTO IPANEMA AVENUE, RIGHT INTO TREASURE BEACH ROAD, LEFT INTO ST. GERAN GROVE, TO THE END POINT AT HAWAII PLACE.

- 12.3 RANK NO.53B IN WARWICK AVENUE TO ADDINGTON HOSPITAL AND RETURN FROM RANK NO.53B IN WARWICK AVENUE TO ADDINGTON HOSPITAL AND RETURN INTO MARKET LINK ROAD, RIGHT INTO MARKET ROAD, LEFT INTO WEST STREET, RIGHT INTO POINT ROAD, LEFT INTO SOUTH BEACH AVENUE/BELL STREET LEFT INTO PRINCE STREET, INTO GILLESPIE STREET LEFT INTO ERSKINE TERRACE, ALONG ERSKINE TERRACE, LEFT INTO RUTHERFORD STREET, RIGHT INTO GILLESPIE STREET LEFT INTO WEST STREET, LEFT INTO FAREWELL STREET, RIGHT INTO SMITH STREET, RIGHT INTO WARWICK AVENUE, INTO RANK 53B IN WARWICK AVENUE.
- 12.4 CHARTER SERVICE
  FROM AUSWENT TAXI RANK TO POINT WITHIN THE PROVINCE OF KZN ONLY.
  NO PICKING UP OR SETTING DOWN OF PASSENGERS EN ROUTE.
- 12.5 WENTWORTH TO BLUFF

FROM WENTWORTH STARTING POINT TO BLUFF PICK 'N PAY, BLUFF SANLAM CENTRE AND BLUFF MEAT SUPPLY INTO ST. GERAN GROVE, RIGHT INTO TREASURE BEACH ROAD, LEFT INTO IPANEMA AVENUE, LEFT INTO OCEANDALE ROAD, RIGHT INTO TREASURE BEACH ROAD RIGHT INTO MARINE DRIVE, LEFT INTO NERISSA ROAD, LEFT INTO HIGHBURY ROAD, INTO QUALITY STREET, LEFT INTO OGLE ROAD, RIGHT INTO RETREAT STREET, LEFT INTO ALABAMA ROAD, RIGHT INTO TARA ROAD, RIGHT INTO AMOORA ROAD, RIGHT INTO CYCAS ROAD, RIGHT INTO WHITEHEAD ROAD, LEFT INTO WEIST ROAD, LEFT INTO CROTON ROAD, RIGHT INTO AMOORA ROAD, INTO OLIVE GROVE, RIGHT INTO IXORA ROAD, RIGHT INTO ARALIA CRESCENT INTO VICTOR LAWLER ROAD, RIGHT INTO AUSTERVILLE, RIGHT INTO QUALITY STREET, LEFT INTO TARA ROAD, DROP OFF AND PICK UP AT PICK 'N PAY CENTRE, ACROSS GREY'S INN ROAD, RIGHT INTO TARA ROAD, AT THE CORNER OF TARA ROAD AND GREYS INN ROAD DROP OFF AND PICK UP PASSENGERS AT BLUFF MEAT SUPPLY DIRECT AND RETURN.

12.6 WENTWORTH TO WENTWORTH

FROM WENTWORTH HOSPITAL IN BOSTON ROAD, TURN RIGHT INTO QUALITY STREET AND PROCEED STRAIGHT, TURN RIGHT INTO RICHARD CARTE ROAD, DROP OFF AND PICK UP PASSENGERS, TURN BACK INTO RICHARD CARTE ROAD, THEN TURN LEFT INTO QUALITY STREET AND PROCEED STRAIGHT AND TURN LEFT INTO BEACON STREET TO WENTWORTH HOSPITAL.



LGKZNG48-2019-MAR

**REGION: ALL** 

12.7 | Wentworth TO WENTWORTH HOSPITAL

INTO ST. GERAN GROVE, RIGHT INTO TREASURE BEACH ROAD, LEFT INTO IPANEMA AVENUE, LEFT INTO OCEANDALE ROAD, RIGHT INTO TREASURE BEACH ROAD RIGHT INTO MARINE DRIVE, LEFT INTO NERISSA ROAD, LEFT INTO HIGHBURY ROAD, INTO QUALITY STREET RIGHT INTO BOSTON ROAD INTO WENTWORTH HOSPITAL, RIGHT INTO QUALITY STREET AND PROCEED STRAIGHT INTO RICHARD CARTE ROAD, DROP OFF AND PICK UP PASSENGERS, TURN BACK INTO RICHARD CARTE ROAD, THEN TURN LEFT INTO QUALITY STREET AND PROCEED STRAIGHT AND TURN INTO BOSTON ROAD TO WENTWORTH HOSPITAL.



**GAZETTE** 

LGKZNG48-2019-MAR

**REGION: ALL** 

1) Application Number: APP0109001

Applicant: BC HLONGWANE ID NO. 5410195726084

Association: UMGABABA SUBURB TAXI OWNERS

**ASSOCIATION** 

3)

4) Applicant Address:

NO 17 PLOVER PLACE YELLOOW WOOD PARK

**DURBAN** 

KWA-ZULU NATAL

4004

5) Existing Licence Holder: NOT APPLICABLE

**ID NO. NOT APPLICABLE** 

6) Existing Licence Holder Address:

NOT APPLICABLE

7) Type of application: NEW OPERATING LICENCE

8) Operating Licence Number: NOTAVAILABLE

Gazette Number: LGKZNG48-2019-MAR

9) Vehicle Type: MINIBUS

**10)** 1 X 15 (SEATED) + 0 (STANDING)

11) Region: NINGIZMU 1

12.1 UMGABABA TO GALLERIA.

FROM TAXI RANK AT UMGABABA RAILWAY STATION, TURN RIGHT R102, PROCEED ON R102 NORTHBOUND TO TURN LEFT P578 PICK AND DROP R102/KINGSWAY ROAD PROCEED TURN LEFT TO ROAD R141 MOSS KOLNIK DR TURN RIGHT TO GALERIA TAXI RANK AND RETURN.

12.2 ILFRACOMBE TO DURBAN

ILFRACOMBE STATION ON R102 PICK AND DROP, TURN RIGHT A83312 PICK AND DROP, TURN AROUND ON A8331 PICK AND DROP, TURN LEFT R102, PROCEED NORTHBOUND PICK AND DROP, EITHER TURN LEFT ON P97 OR TURN LEFT ON D1062 PICK AND DROP, TURN RIGHT P197 PICK AND DROP, TURN LEFT P728 PICK AND DROP, TURN AROUND AT AFRICA CHURCH PICK AND DROP, TURN LEFT P197 PICK AND DROP, TURN RIGHT P578 PICK AND DROP, TURN RIGHT R102, TURN AROUND AT UMGABABA STATION PICK AND DROP, TURN LEFT P578 PICK AND DROP PROCEED R102 NORTHBOUND PICK AND DROP, TURN LEFT P578 PICK AND DROP, TURN LEFT ADAMS ROAD, TURN RIGHT R102/ KINGSWAY ROAD AND PICK AND DROP, BECOMING PROSPECTON ROAD, TURN LEFT OLD MAIN ROAD, TURN RIGHT ALEXANDRA AVENUE, TURN AROUND AT THE ISIPINGO TAXI RANK ON ALEXANDRA AVENUE, TURN LEFT OLD MAIN ROAD, TURN RIGHT R102, TURN LEFT TO N2, TURN LEFT M4/ ALBERT LUTHULI HIGHWAY, TURN LEFT MOORE ROAD, TURN RIGHT WARWICK AVENUE OFF LOADING, TURN RIGHT WEST STREET, RIGHT INTO BROAD STREET, RIGHT INTO SMITH STREET, TURN RIGHT INTO RUSSELL STREET, TURN LEFT AT ALEXANDRA STREET, LEFT M4 AND RETURN ON THE SAME ROUTE AS THE FORWARD TRIP.

12.3 ISIPINGO TO UMKOMAAS

FROM ISIPINGO 'C' RANK ALEXANDER AVENUE, TURN LEFT THOMAS LANE, TURN RIGHT CHURCH LANE, TURN LEFT OLD MAIN ROAD, TURN RIGHT TO PROSPECTON ROAD, ON PROSPECTON EITHER TURN RIGHT N2, LEFT ADAMS ROAD, RIGHT KINGSWAY ROAD, OR PROCEED ALONG PROSPECTON ROAD BECOMING KINGSWAY ROAD/ R102, PICK AND DROP AT AMAZIMTOTI RAILWAY STATION, PROCEED ALONG R102 AND DROP AT WINKELSPRUIT, LEFT INTO UMGABABA RAILWAY STATION, PICK AND DROP, RETURN BACK TO R102, PROCEED ALONG R102, PROCEED ALONG R102 SOUTHBOUND, TURN RIGHT P578 PICK AND DROP. TURN LEFT P197 PICK AND DROP, TURN RIGHT P728, PICK AND DROP ON P197 EITHER TURN LEFT ON D1062 OR TURN RIGHT P97 PICK AND DROP ALONG BOTH ROADS AND TURN RIGHT R102, PROCEED ALONG R102 PASS IIFRACOMBE RAILWAY STATION PICK AND DROP, TURN RIGHT R83303, TURN RIGHT A83307, TURN LEFT A8327, TURN AROUND ON A83272, TURN RIGHT R102, TURN LEFT MOODIE STREET, TURN LEFT BARROW STREET, TURN RIGHT HARVEY STREET, TURN RIGHT BISSET STREET, TURN PATTERSON STREET AND RANK OUTSIDE BRIAN SUPERMARKET AND RETURN BACK ON SAME ROUTE.



LGKZNG48-2019-MAR

**REGION: ALL** 

### 12.4 UMGABABA TO ISIPINGO.

FROM TAXI RANK AT UMGABABA RAILWAY STATION, TURN RIGHT R102, PROCEED ON R102 NORTHBOUND PICK AND DROP, TURN LEFT P578 PICK AND DROP, TURN RIGHT N2, TURN LEFT ADAMS ROAD, TURN RIGHT R102 / KINGSWAY ROAD NORTHBOUND PICK AND DROP, TURN RIGHT ALEXANDRA AVENUE TO ISIPINGO C RANK AND RETURN BACK ON THE SAME ROUTE.

ΩR

PROCEED ON R102 PICK AND DROP, PASS KARRIDENE STATION PICK AND DROP, TURN RIGHT ARAUCARIA ROAD PICK AND DROP, TURN AROUND AT KINGSBURGH CENTRE PICK AND DROP, PROCEED ON R102 NORTHBOUND, PASS WARNER BEACH PICK AND DROP, PASS DOONSIDE STATION PICK AND DROP, PASS AMAZIMTOTI STATION PICK AND DROP, BECOMING PROSPECTON ROAD PICK AND DROP, TURN LEFT OLD MAIN ROAD, TURN RIGHT ALEXANDRA AVENUE AND ISIPINGO C RANK AND RETURN ON THE SAME ROUTE.



LGKZNG48-2019-MAR

**REGION: ALL** 

1) Application Number: APP0109005

Applicant: NC NDLOVU ID NO. 8409155777084

3)

9)

Association: M.N.R (UMLAZI WEST) TAXI ASSOCIATION

2) Gazette Number: LGKZNG48-2019-MAR

4) Applicant Address:

D 1179 UMLAZI T/SHIP P O UMLAZI

DURBAN

KWA-ZULU NATAL

4066

5) Existing Licence Holder: VR NDLOVU

ID NO. 7406255375083

6) Existing Licence Holder Address:

D 1179 UMLAZI T/SHIP

P O UMLAZI DURBAN

KWA-ZULU NATAL

4066

Type of application: DECEASED TRANSFER AND NEW 8)
 OPERATING LICENCE AND CONVERSION

Vehicle Type: MINIBUS TAXI

8) Operating Licence Number: 1271330

**10)** 1 X 9-16 (SEATED) + 0 (STANDING)

11) Region: NINGIZMU 2

- KZNBRCDBN001710, ROUTE 10A (IV) DALTON TAXI RANK M4 (SOUTHERN FREEWAY), LEFT EDWIN SWALES OFF-RAMP, RIGHT INTO SOUTH COAST ROAD, INTO EDWIN SWALES VC DRIVE, INTO UMBILO 12.1 ROAD, GALE STREET, MOORE ROAD, RIGHT INTO SYDNEY ROAD / WILLIAMS ROAD TO DALTON TAXI RANK. ALTERNATIVELY SOUTH COAST ROAD, WESLEY ROAD, MAYDON ROAD, LEFT INTO MOORE ROAD, INTO WILLIAMS ROAD / SYDNEY ROAD, INTO DALTON TAXI RANK. (V) CLAIRWOOD: (A) CLAIRWOOD VIA MONTCLAIR - MANGOSUTHU HIGHWAY, LEFT OLD SOUTH COAST, LEFT INTO PENDLEBURY ROAD, RIGHT INTO LEISCESTER ROAD, LEFT INTOP KENYON HOWDEN ROAD, RIGHT INTO MONTCLAIR ROAD, RIGHT INTO WOOD ROAD, INTO ROLAND CHAPMAN DRIVE, RIGHT INTO BLAMEY ROAD, RIGHT INTO SOUTH COAST ROAD, MANGOSUTHU HIGHWAY UMLAZI (B) CLAIRWOOD MANGOSUTHU HIGHWAY, OLD SOUTH COAST ROAD, SOUTH COAST ROAD, RIGHT INTO SIRDAR ROAD, AND RETURN ALONG SOUTH COAST ROAD, RIGHT INTO MANGOSUTHU HIGHWAY UMLAZI. RESTRICTION: NO PICKING UP OF PASSENGERS WITHIN THE MONTCLAIR ARE FROM ENTERING PENDLEBURY ROAD UNTIL REACHING SOUTH COAST ROAD. (VII) BLUFF MANGOSUTHU HIGHWAY, M4 (SOUTHERN FREEWAY), HIMALAYAS OFF- RAMP INTO SERVICES ROAD RIGHT INTO DURANTA ROAD LEFT INTO TARA ROAD INTO GRAYS INN ROAD AND PROCEED RIGHT INTO TARA ROAD, INTO RICHARDSON ROAD INTO WESELEY ROAD LEFT INTO LIGHTHOUSE ROAD LEFT INTO BLUFF ROAD (M16) AND PROCEED TO SOUTH COAST ROAD LEFT INTO SOUTH COAST ROAD RIGHT INTO MANGOSUTHU HIGHWAY AND PROCEED TO STARTING POINT AS PER THE FORWARD ROUTE ROUTE IN REVERSE. CONDITIONS: NO PICKING UP OF PASSENGERS ALONG THE ROUTE OTHER THAT THOSE DESTINATED FOR UMLAZI.
- **12.2** M.N.R. UMLAZI WEST TAXI ASSOCIATION.

DURBAN METRO-DURBAN METRO.

FROM THE CORNER OF NQEWELE ROAD AND UKHOZI ROAD (UMLAZI STATION) ALONG NGQWELE ROAD, LEFT INTO ROAD NO 804, INTO ZIHLAHLA ROAD, RIGHT INTO UKHOZI ROAD, LEFT INTO MANGOSUTHU HIGHWAY AND PROCEED TO CNR RD 1202 AND MANGOSUTHU HIGHWAY (EZINDONGENI).

- 12.3 2. FROM CORNER NGQWELE ROAD AND UKHOZI ROAD (UMLAZI STATION), ALONG UKHOZI ROAD, LEFT INTO MANGOSUTHU HIGHWAY, AND PROCEED TO CORNER OF ROAD 1202 AND MANGOSUTHU HIGHWAY (EZINDONGENI).
- 12.4 FROM THE CORNER OF NGQWELE ROAD AND UKHOZI ROAD (UMLAZI STATION), ALONG NGQWELE ROAD, RIGHT INTO MANGOSUTHU HIGHWAY, LEFT INTO JOSIAH DLAMINI ROAD, INTO ROAD NO.1102, LEFT INTO ROAD NO.1103, RIGHT INTO MANGOSUTHU HIGHWAY AND PROCEED TO EZINDONGENI.
- 12.5 FROM THE CORNER OF NGQWELE ROAD AND UKHOZI ROAD (UMLAZI STATION), ALONG UKHOZI ROAD, RIGHT INTO MANGOSUTHU HIGHWAY, LEFT INTO JOSIAH DLAMINI ROAD, RIGHT INTO MPEVU ROAD, LEFT INTOROAD NO.108075 AND RETURN, LEFT INTO MPEVU ROAD, LEFT INTO SCQALABA AVENUE, RIGHT INTO MPEVU ROAD, RIGHT INTO ROAD NO.1002, LEFT INTO ROAD NO.1103, RIGHT INTO MANGOSUTHU HIGHWAY AND PROCEED EZINDONGENI.
- 12.6 FROM THE CORNER OF NGQWELE ROAD AND UKHOZI ROAD (UMLAZI STATION), ALONG NGQWELE ROAD, INTO ROAD NO.1103, LEFT INTO ROAD NO.1204 AND PROCEED TO EZINDONGENI.



LGKZNG48-2019-MAR

**REGION: ALL** 

- FROM THE CORNER OF NGQWELE ROAD AND UKHOZI ROAD (UMLAZI STATION), ALONG NGQWELE ROAD, LEFT INTO MANGOSUTHU HIGHWAY, RIGHT INTO ROAD NO.1403, INTO ROAD NO.1203, RIGHT INTO ROAD NO.1204 AND PROCEED TO EZINDONGENI.
- 12.8 FROM CORNER OF NGQWELE ROAD AND UKHOZI ROAD (UMLAZI STATION), ALONG NGQWELE ROAD, LEFT INTO MANGOSUTHU HIGHWAY, RIGHT INTO ROAD NO.1204, LEFT INTO ROAD NO.1203, INTO ROAD NO.1403, LEFT INTOPHILA NDWANDWE ROAD, LEFT INTO MANGOSUTHU HIGHWAY AND PROCEED TO EZINDONGENI.
- FROM THE CORNER OF NGQWELE ROAD AND UKHOZI ROAD (UMLAZI STATION), ALONG NGQWELE ROAD, INTO ROAD NO.1103, RIGHT INTO MABHUDU ROAD, LEFT INTO MQANGALA ROAD, RIGHT INTO MAPHUTHA ROAD, AND RETURN ALONG MAPHITHA ROAD, LEFT INTO MQANGALA ROAD, RIGHT INTO MAPHITHA ROAD, AND RETURN ALONG MAPHUTHA ROAD, LEFT INTO MQANGALA ROAD, RIGHT INTO MABHUDA ROAD, RIGHT INTO ROAD NO.1103, LEFT INTO ROAD NO.1204 AND PROCEED TO EZINDONGENI.
- 12.10 FROM CORNER OF NGQWELE ROAD AND UKHOZI ROAD (UMLAZI STATION), ALONG NGQWELE ROAD, LEFT INTO MNAGOSUTHU HIGHWAY, LEFT INTO ROAD NO. 403, RIGHT INTO VENI YENI ROAD, RIGHT INTO SOLOMON MAHLANGU ROAD, LEFT INTO MANGOSUTHU HIGHWAY.
- **12.11** FROM ALL THE ROUTES (1-) ABOVE INTO MANGOSUTHU HIGHWAY THEN: (A) EMAWELENI

LEFT INTO ROAD NO. 2003 AND PROCEED TO EMALWENI AND RETURN TO UMLAZI STATION ALONG ANY OF THE ROUTES ABOVE.

## (B) UMSHIYENI HOSPITAL

LEFT INTO ROAD LEADING TO EMSHIYENI HOSPITAL DROPPING OFF AND PICKING UP PASSENGERS AND RETURN TO UMLAZI STATION ALONG ANY OF THE ROUTES.

## (C) EZIMBUZINI TAXI RANK:

RIGHT INTO VENI YENI ROAD, INTO ROAD NO 12, INTO OLD SOUTH COAST ROAD, TO REUNION STATION TO DROP OFF PASSENGERS AND RETURN ALONG OLD SOUTH COAST ROAD, INTO ROAD NO 12 AND PROCEED TO EZIMBUZINI TAXI RANK.

#### RETURN:

FROM EZIMBUZINI TAXI RANK, INTO ROAD NO 12 INTO VENI YENI, MANGOSUTHU HIGHWAY AND PROCEED ALONG ANY ROUTES (1-9) ABOVE.



LGKZNG48-2019-MAR

**REGION: ALL** 

12.12 FROM ALL THE ROUTES (1 – 9) ABOVE INTO MANGOSUTHU HIGHWAY THEN.

10. (A.) EMAWELENI: LEFT INTO ROAD NO. 2003 AND PROCEED TO EMAWELENI AND RETURN TO UMLAZI STATION ALONG ANY OF THE ROUTES ABOVE.

10. (B.) UMSHIYENI HOSPITAL: LEFT INTO A ROAD LEADING TO EMSHIYENI HOSPITAL DROPPING OFF AND PICKING UP PASSENGERS AND RETURN TO UMLAZI STATION ALONG ANY OF THE ROUTES ABOVE.

10. (C.) EZIMBUZINI TAXI RANK: RIGHT INTO VENI YENI ROAD, INTO ROAD NO. 12, INTO OLD SOUTH COAST ROAD, TO REUNION STATION TO DROP OFF PASSENGERS AND RETURN ALONG OLD SOUTH COAST ROAD, INTO ROAD NO. 12 AND PROCEED TO EZIMBUZINI TAXI RANK.

RETURN.

FROM EZIMBUZINI TAXI RANK, INTO ROAD NO. 12 INTO VENI YENI, MANGOSUTHU HIGHWAY AND PROCEED ALONG ANY OF ROUTES (1-9) ABOVE.

10 (D.) UMLAZI TO DURBAN:

(I) PINE STREET NORTH TAXI RANK: INTO THE M4, RIGHT INTO WEST STREET, FIELD STREET, PINE STREET

(II) UNIVERSITY AVENUE TAXI RANK: INTO M4, LEFT INTO MOORE ROAD, WARWICK AVENUE, ALICE STREET, RIGHT INTO GREY STREET, PINE, RUSSEL, LEOPOLD ROAD, MARKET, SERVICE ROAD, UNIVERSITY AVENUE T/R.

(III) POINT ROAD: WEST STREET, RIGHT INTO POINT ROAD, RIGHT INTO BAY TERRACE, RIGHT INTO SHEPSTONE STREET, LEFT INTO PINE STREET TO PINE STREET OR UNIVERSITY AVENUE TAXI RANK.

(IV) DALTON TAXI RANK: M4 (SOUTHERN FREEWAY), LEFT EDWIN SWALES OFF-RAMP, RIGHT INTO SOUTH COAST ROAD, INTO EDWIN SWALES VC DRIVE, INTO UMBILO ROAD, GALE STREET, MOORE ROAD, RIGHT INTO SYDNEY ROAD / WILLIAMS ROAD TO DALTON TAXI RANK. ALTERNATIVELY SOUTH COAST ROAD, WISELY ROAD, MAYDON ROAD, LEFT INTO MOORE ROAD, INTOWILLIAMS ROAD / SYDNEY ROAD, INTO DALTON ROAD TAXI RANK.

## (V) CLAIRWOOD:

(A) CLAIRWOOD VIA MONTCLAIR – MANGOSUTHU HIGHWAY, LEFT OLD SOUTH COAST ROAD, LEFT INTO PENDLEBURY ROAD, RIGHT INTO LEISCESTER ROAD, LEFT INTO KENYON HOWDEN ROAD, RIGHT INTO MONTCLAIR ROAD, RIGHT INTO WOOD ROAD, INTO ROLAND CHAPMAN DRIVE, RIGHT INTO BLAMEY ROAD, RIGHT INTO SOUTH COAST ROAD, MANGOSUTHU HIGHWAY UMLAZI.

(B) CLAIRWOOD – MANGOSUTHU HIGHWAY, OLD SOUTH COAST ROAD, SOUTH COAST ROAD, RIGHT INTO SIRDAR ROAD, AND RETURN ALONG SOUTH COAST ROAD, RIGHT INTO MANGOSUTHU HIGHWAY UMLAZI.

RESTRICTION: NO PICKING UP OF PASSENGERS WITHIN THE MONTCLAIR AREA FROM ENTERING PENDLEBURY ROAD UNTIL REACHING SOUTH COAST ROAD.

(VI) JACOBS:

(A). MANGOSUTHU HIGHWAY, M4 (SOUTHERN FREEWAY), HIMALAYAS ROAD OFF-RAMP, RIGHT INTO DURANTA ROAD, LEFT INTO LANSDOWNE ROAD, RIGHT INTO LERWICK ROAD, LEFT INTO CHAMBERLAIN ROAD, LEFT INTO BLUFF ROAD, LEFT INTO SOUTH COAST ROAD OR RETURN ALONG SOME ROUTE TO UMLAZI.

(B).JACOBS VIA WERNA- MANGOSUTHU HIGHWAY, SOUTH COAST ROAD, RIGHT INTO HIMALAYAS ROAD, CONTINUE ALONG HIMALAYAS ROAD AND CONTINUE AS PER ROUTE (A)ABOVE.



LGKZNG48-2019-MAR

**REGION: ALL** 

### 12.13 UMLAZI TO PINETOWN.

11.1- VIA NEW GERMANY.

MANGOSUTHU HIGHWAY, N2 FREEWAY, N3 (WESTERN FREEWAY), M13, LEFT INTO EDEN ROAD, OFF-RAMP RIGHT INTO STAPLETON ROAD, LEFT INTO OLD MAIN ROAD, RIGHT INTO ESKIM ROAD, LEFT INTO SHEPSTONE ROAD, RIGHT INTO CROMPTON STREET, RIGHT INTO HILL STREET AND PROCEED TO TAXI RANK.

11.2- OLD MAIN ROAD.

MANGOSUTHU HIGHWAY, N2 FREEWAY, N3 WESTERN FREEWAY, M13 LEFT INTO EDEN ROAD, OFF-RAMP RIGHT INTO STAPLETON ROAD, LEFT INTO OLD MAIN ROAD, LEFT INTO CROMPTON STREET, RIGHT INTO HILL STREET AND PROCEED TO TAXI RANK.

11.3- WESTMEAD.

MANGOSUTHU HIGHWAY, N2 FREEWAY, N3 WESTERN FREEWAY, RIGHT INTO RICHMOND ROAD, LEFT INTO WESTMEAD ROAD, RIGHT INTO ALBERT ROAD, LEFT INTO ALEXANDER ROAD, LEFT INTO TRAFFORD ROAD, RIGHT INTO GILLITS ROAD, LEFT INTO RICHMOND ROAD, INTO OLD MAIN ROAD, RIGHT INTO CROMPTON STREET, RIGHT INTO HILL STREET AND PROCEED TO THE TAXI RANK.

12.14 CORNER OF NQWELE ROAD AND UKHOZI ROAD UMLAZI STATION - DURBAN (PINE STREET TAXI RANK).

FROM THE CORNER OF NGWELE ROAD AND UKHOZI ROAD (UMLAZI STATION) ALONG UKHOZI ROAD RIGHT INTO MANGOSUTHU HIGHWAY LEFT INTO JOSIAH DLAMINI ROAD RIGHT INTO MPEVU ROAD LEFT INTO ROAD NO 108075 AND RETURN LEFT TO MPEVU ROAD LEFT INTO SOQALABA AVENUE INTO SIQANDU ROAD AND RETURN ALONG SINQANDU INTO SOQALABA AVENUE RIGHT INTO MPEVU ROAD RIGHT INTO ROAD NO 1002 LEFT INTO ROAD 1103 RIGHT INTO MANGOSUTHU HIGHWAY AND PROCEED TO EZINDONDENI OFF LOAD AND LOAD TURN INTO THE M4 RIGHT INTO WEST STREET, FIELD STREET TO PINE TAXI RANK.

12.15 CORNER OF NGQWELE ROAD AND UKHOZI ROAD UMLAZI STATION - DURBAN (UNIVERSITY AVENUE TAXI RANK)

FROM THE CORNER OF NGWELE ROAD AND UKHOZI ROAD (UMLAZI STATION) ALONG NGQWELE ROAD LEFT INTO ROAD NO 1204 AND PROCEED TO EZINDONGENI OFFLOAD AND LOAD TURN INTO M4 LEFT INTO MOORE ROAD WARWICK AVENUE, ALICE STREET RIGHT INTO GREY STREET, PINE STREET, RUSSEL ROAD, LOPOLD ROAD, MARKET, SERVICE ROAD, UNIVERSITY AVENUE TAXI RANK.

12.16 CORNER OF NQWELE ROAD AND UKHOZI ROAD UMLAZI STATION – JACOBS.

FROM THE CORNER OF NGWELE ROAD AND UKHOZI ROAD (UMLAZI STATION) ALONG NGQWELE ROAD LEFT INTO ROAD NO 804, INTO ZIHLAHLA ROAD, RIGHT INTO UKHOZI ROAD, LEFT INTO MANGOSUTHU HIGHWAY AND PROCEED TO CORNER OF ROAD NO 1202 AND MANGOSUTHU HIGHWAY (EZINDONGENI) OFFLOAD AND LOAD, INTO MANGOSUTHU HIGHWAY, M4(SOUTHERN FREEWAY), HIMALAYAS ROAD OFF RAMP, RIGHT INTO DURANTA ROAD, LEFT INTO LANSDOWNE ROAD, RIGHT INTO LERWICK ROAD, LEFT INTO CHAMBERLAIN ROAD, LEFT INTO BLUFF ROAD, LEFT INTO SOUTH COAST ROAD AND RETURN ALONG THE SAME ROUTE.

11.B. JACOBS VIA WEMA: MANGOSUTHU HIGHWAY, SOUTH COASTS ROAD, RIGHT INTO HIMALAYAS ROAD AND CONTINUE AS PER ROUTE (A) ABOVE.

12.17 CORNER OF NQWELE ROAD AND UKHOZI ROAD UMLAZI STATION - CLAIRWOOD.

FROM THE CORNER OF NGWELE ROAD AND UKHOZI ROAD (UMLAZI STATION) ALONG NGQWELE ROAD INTO ROAD 1103, RIGHT INTO SIMELANE ROAD INTO MUGABE ROAD, RIGHT INTO SOUTH SPINAL ROAD PROCEED TO UMLAZI CC.

RETURN ALONG SOUTH SPINAL ROAD, LEFT INTO MUGABE ROAD INTO SIMELANE ROAD, RIGHT INTO ROAD NO 1103, LEFT INTO ROAD NO 1103, LEFT INTO ROAD 1204 AND PROCEED TO EZINDONGENI OFF LOAD AND LOAD. INTO MANGOSUTHU HIGHWAY, LEFT INTO OLD SOUTH COAST ROAD, LEFT INTO PENDLEBURY ROAD, RIGHT INTO LEICHESTER ROAD, LEFT INTO KENYON HOWDEN ROAD, RIGHT IONTO MONCLAIR ROAD, RIGHT INTO WOOD ROAD, INTO ROLAND CHAMPAN DRIVE, RETURN IN REVERSE.



LGKZNG48-2019-MAR

**REGION: ALL** 

12.18 CORNER OF NQWELE ROAD AND UKHOZI ROAD UMLAZI STATION, SPRINGFIELD PARK.

FROM THE CORNER OF NGWELE ROAD AND UKHOZI ROAD (UMLAZI STATION) ALONG NGQWELE ROAD, RIGHT INTO MANGOSUTHU HIGHWAY, LEFT INTO JOSIAH DLAMINI ROAD, INTO ROAD 1102, LEFT INTO ROAD 1103, RIGHT INTO MANGOSUTHU HIGHWAY AND PROCEED TO EZINDONGENI, OFFLOAD AND LOAD PROCEED FROM MANGOSUTHU HIGHWAY INTO ANS ALONG N2, RIGHT INTO INANDA ROAD (M21) TO SPRINGFIELD INDUSTERIAL AREA, DROPPING OFF PASSENGERS AND PICKING UP AT DESIGNATED TAXI STOPS AND TURN LEFT INTO SEACOW LAKE ROAD AND RETURN ALONG SEACOW LAKE TO INANDA ROAD (M21) AT ROCHDALE PARK INTERSECTION TURN RIGHT INTO INANDA ROAD, LEFT ONTO N2 AND RETURN TO UMLAZI ALONG THE SAME ROUTE IN REVERSE. CONDITIONS: NO PASSENGER MAY BE PICKED UP AT SPRINGFIELD PARK OR ALONG INANDA ROAD AND SEACOW LAKE ROAD OTHER THAN THOSE DESTINED FOR UMLAZI.

12.19 CORNER OF NGQWELE ROAD AND UKHOZI ROAD UMLAZI STATION? DURBAN (ALTERNATIVE).

FROM THE CORNER OF NGWELE ROAD AND UKHOZI ROAD (UMLAZI STATION) ALONG NGQWELE ROAD LEFT INTO MANGOSUTHU HIGHWAY RIGHTR INTO ROAD 1403, INTO ROAD 1203, RIGHT INTO ROAD NO 1204 AND PROCEED TO EZINDONGENI OFF LOAD AND LOAD LEFT INTO MANGOSUTHU HIGHWAY INTO M4 INTO WEST STREET RIGHT INTO TO POINT ROAD, RIGHT INTO BAY TERRACE, RIGHT INTO SHEPTONE STREET, LEFT INTO PINE STREET TO PINE STREET OR UNIVERSITY AVENUE TAXI RANK, LOAD AND RETURN IN REVERSE.

12.20 CORNER OF NGQWELE ROAD AND UKHOZI ROAD UMLAZI STATION - WESTMEAD (PINETOWN).

FROM THE CORNER OF NGWELE ROAD AND UKHOZI ROAD (UMLAZI STATION) ALONG NGQWELE ROAD INTO ROAD 1103, LEFT INTO ROAD 1024 AND PROCEED TO EZINDONGENI OFFLOAD AND LOAD. N2 FREEWAY, N3 (WESTERN FREEWAY), RIGHT INTO RICHMOND ROAD, LEFT INTO WESTMEAD ROAD, RIGHT INTO ALBERT ROAD, LEFT INTO ALEXANDRA ROAD, LEFT INTO TRAFFORD ROAD, RIGHT INTO GILLITS ROAD, LEFT INTO RICHMOND ROAD, INTO OLD MAIN ROAD, RIGHT INTO CROMPTON STREET, RIGHT INTO HILL STREET AND PROCEED TO TAXI RANK AND PROCEED TO TAXI RANK AND RETURN ALONG THE SAME ROUTE IN REVERSE

12.21 CORNER OF NQWELE ROAD AND UKHOZI ROAD UMLAZI STATION – PINETOWN

FROM THE CORNER OF NGWELE ROAD AND UKHOZI ROAD (UMLAZI STATION) ALONG UKHOZI ROAD, LEFT INTO MAGOSUTHU HIGHWAY AND PROCEED TO CORNER OF ROAD 1202 AND MANGOSUTHU HIGHWAY(EZINDONGENI) OFF LOAD AND LOAD, MANGOSUTHU HIGHWAY, N2 FREEWAY, N3 (WESTERN FREEWAY), M13, LEFT INTO EDEN ROAD OFF RAMP, RIGHT INTO STAPLETON ROAD, LEFT INTO OLD MAIN ROAD, RIGHT INTO ESCOM ROAD, LEFT INTO SHEPSTONE ROAD, RIGHT INTO CROMPTON ROAD, RIGHT INTO HILL STREET AND PROCEED TO TAXI RANK AND RETURN ALONG THE SAME ROUTE IN REVERSE.

12.22 CORNER OF NGQWELE ROAD AND UKHOZI ROAD UMLAZI STATION - ALTERNATIVE PINETOWN.

FROM CORNER OF NGQWELE ROAD ND UKHOZI ROAD (UMLAZI STATION) ALONG UKHOZI ROADRIGHT INTO MANGOSUTHU HIGHWAY, LEFT INTO JASIAH DLAMINI ROAD, RIGHT INTO MPEVU ROAD, LEFT INTO ROAD 108075 AND RETURN, LEFT INTO MPEVU ROAD, LEFT INTO SOQALABA AVENUE INTO SINQANDU ROAD AND RETURN ALONG ISINQANDU ROAD INTO SOQALABA AVENUE, RIGHT INTO MPEVU ROAD, RIGHT INTO ROAD 1002, LEFT INTO ROAD 1103, RIGHT INTO MANGOSUTHU HIGHWAY AND PROCEED TO EZINDONGENI, OFFLOAD AND LOAD, N2 FREEWAY, N3(WESTERN FREEWAY), M13, LEFT EDEN ROAD OFF RAMP, RIGHT INTO STAPLETON ROAD, LEFT INTO OLD MAIN ROAD, LEFT INTO CROMPTON STREET, RIGHT INTO HILL STREET AND PROCEED TO THE TAXI RANK AND RETURN ALONG THE SAME ROUTE IN REVERSE.

12.23 CORNER OF NGQWELE ROAD AND UKHOZI ROAD UMLAZI STATION - EMAWELENI.

FROM CORNER OF NGQWELE ROAD AND UKHOZI ROAD (UMLAZI STATION) ALONG NGQWELE ROAD LEFT INTO ROAD 804 INTO ZIHLAHLA ROAD RIGHT INTO UKHOZI ROAD LEFT INTO MANGOSUTHU HIGHWAY AND PROCEED TO CORNER OF ROAD 1202 AND MANGOSUTHU HIGHWAY (EZINDONGENI) OFF LOAD AND LOAD TURN LEFT INTO ROAD NO 2003 AND PROCEED TO EMAWELENI AND RETURN TO UMLAZI STATION ALONG OF THE ROUTES BELOW.



LGKZNG48-2019-MAR

**REGION: ALL** 

12.24 CORNER OF NGQWELE ROAD AND UKHOZI ROAD UMLAZI STATION - EZIMBUZINI.

FROM THE CORNER OF NGWELE ROAD AND UKHOZI ROAD (UMLAZI STATION) ALONG NGQWELE ROAD RIGHT INTO MANGOSUTHU HIGHWAY LEFT INTO JOSAIH DLAMINI ROAD, INTO ROAD NO 1102 LEFT INTO ROAD NO 1103 RIGHT INTO MANGOSUTHU HIGHWAY AND PROCEED TO EZINDONGENI OFF LOAD AND LOAD TURN RIGHT INTO VENI YENI ROAD INTO ROAD NO 12 INTO OLD SOUTH COAST ROAD TO REUNION STATION TO DROP OFF PASSENGERS AND RETURN ALONG OLD SOUTH COAST ROAD INTO ROAD NO 12 AND PROCEED TO EZIMBUZINI TAXI RANK.

12.25 CORNER OF NQWELE ROAD AND UKHOZI ROAD UMLAZI STATION - EMSHIYENI HOSPITAL.

FROM THE CORNER OF NGWELE ROAD AND UKHOZI ROAD (UMLAZI STATION) ALONG UKHOZI ROAD TURN LEFT INTO MANGOSUTHU HIGHWAY AND PROCEED TO CORNER OF ROAD NO 1202 AND MANGOSUTHU HIGHWAY (EZINDONGENI) OFF LOAD AND LOADTURN LEFT INTO THE ROAD LEADING TO MSHIYENI HOSPITAL DROPPING OFF AND PICKING UP PASSENGERS AND RETURN TO UMLAZI STATION ALONG ANY OF THE ROUTE BELOW.

12.26 CORNER OF NOWELE ROAD AND UKHOZI ROAD UMLAZI STATION - DALTON ROAD TAXI RANK.

FROM THE CORNER OF NGWELE ROAD AND UKHOZI ROAD (UMLAZI STATION) ALONG NGQWELE ROAD LEFT INTO MANGOSUTHU HIGHWAY, RIGHT INOT ROAD 1204, LEFT INTO ROAD 1203, INTO ROAD 1403, LEFT INTO PHILA NDWANDWE ROAD, LEFT INTO MANGOSUTHU HIGHWAY AND PROCEED TO EZINDONGENI OFF LOAD AND LOAD, LEFT INTO MANGOSUTHU HIGHWAY INTO M4(SOUTHERN FREEWAY) LEFT INTO EDWIN SWALES OFF RAMP, INTO SOUTH COAST ROAD INTO EDWIN SWALES VC DRIVE, INTO UMBILO ROAD, GALE STREET, MOORE ROAD, RIGHT INTO SYNEY ROAD/WILLIAMS ROAD TO DALTON TAXI RANK ALTERNATIVELY SOUTH COAST ROAD, WISLEY ROAD, MAYDON ROAD, LEFT INTO MOORE ROAD INTO WILLAMS ROAD/SYDNEY ROAD TO DALTON TAXI RANK,LOAD AND RETURN IN REVERSE.

12.27 CORNER OF NGQWELE ROAD AND UKHOZI ROAD UMLAZI STATION - BLUFF.

FROM THE CORNER OF NGWELE ROAD AND UKHOZI ROAD (UMLAZI STATION) ALONG NGQWELE ROAD LEFT INTO MANGOSUTHU HIGHWAY, LEFT INTO ROAD NO 403 RIGHT INTO VENI YENI ROAD, RIGHT INTO SOLOMON MAHLANGU ROAD, LEFT INTO MANGOSUTHU HIGHWAY, MANGOSUTHU HIGHWAY M4(SOUTHERN FREEWAY), HIMALAYS OFF RAMP INTO SERVICES ROAD RIGHT INTO DURANTA ROAD, LEFT INTO TARA ROAD, INTO GRAY'S INN ROAD AND PROCEED RIGHT INTO TARA ROAD INTO WESLEY ROAD, LEFT INTO LIGHT HOUSE ROAD, LEFT INTO BLUFF ROAD (M16), AND PROCEED TO SOUTH COAST ROAD, LEFT INTO SOUTH COAST ROAD RIGHT INTO MANGOSUTHU HIGHWAY AND PROCEED TO THE STARING POINT AS PER FORWARD ROUTE IN REVERSE.CONDITION: NO PICKING UP OF PASSENGERS ALONG THE ROUTE OTHER THEN THOSE DESTINED FOR UMLAZI.

12.28 | CORNER OF NQWELE ROAD AND UKHOZI ROAD UMLAZI STATION - SOUTH COAST ROAD

FROM THE CORNER OF NGWELE ROAD AND UKHOZI ROAD (UMLAZI STATION) ALONG NGQWELE ROAD INTO ROAD 1103,RIGHT INTO MABHUDA ROAD, LEFT INTO MQANGALA ROAD, RIGHT INTO MAPHUTHA ROAD AND RETURN ALONG MAPHUTHA ROAD, LEFT INTO MQANGALA ROAD, RIGHT INTO MAPHUTHA ROAD AND RETURN ALONG NAPHUTHA ROAD, RIGHT INTO MABHUDA ROAD, RIGHT INTO ROAD NO 1103, LEFT INTO ROAD NO 1204 AND PROCEED TO EZINDONGENI OFFLOAD AND LOAD INTO MANGOSUTHU HIGHWAY, OLD SOUTH COAST ROAD, SOUTH COAST ROAD, RIGHT INTO SIRDAR ROAD AND RETURN ALONG SOUTH COAST ROAD, RIGHT INTO MANGOSUTHU HIGHWAY TO UMLAZI,RETURN IN REVERSE.

RESTRICTION: NO PICKING UP OF PASSENGERS WITHIN THE MONTCLAIR AREA FROM ENTERING PENDLEBURY ROAD UNTIL REACHING SOUTH COAST ROAD.

4)

6)



# GAZETTE

LGKZNG48-2019-MAR

**REGION: ALL** 

1) **Application Number: APP0109070** 

Applicant: WS MBATHA ID NO. 7001015568083

Association: AVOCA-HILLS DUFFS ROAD TAXI

ASSOCIATION

3)

5) Existing Licence Holder: NOT APPLICABLE

**ID NO. NOT APPLICABLE** 

Type of application: NEW OPERATING LICENCE 7)

9) Vehicle Type: MINIBUS

11) Region: GREATER NORTH

8) **Operating Licence Number: NOTAVAILABLE** 

**Existing Licence Holder Address:** 

Gazette Number: LGKZNG48-2019-MAR

10) 1 X 15 (SEATED) + 0 (STANDING)

Applicant Address:

NOT APPLICABLE

**DURBAN** 

4051

20 POMER GRANITES ROAD

12.1 AVOCA HILLS TO PHOENIX

> FROM AVOCA HILLS QUARRY HEIGHTS DR. LEFT QUEEN NANDI DRIVE, RIGHT AVOCA HILLS DRIVE, TURN RIGHT TO P577 BECOMING R102, TURN LEFT INTO PHOENIX HIGHWAY, RIGHT INTO PARTHETON STREET, LEFT INTO PANDORA STREET, AND PROCEED TO THE PHOENIX TAXI RANK AND RETURN.

12.2 AVOCA HILLS TO POINT ROAD

> FROM AVOCA HILLS DR LEFT QUEEN NANDI DRIVE RIGHT QUARRY HEIGHTS DR TURN AROUND QUARRY HEIGHTS TURN RIGHT TO QUEEN NANDI DR. TURN RIGHT TO NORTH COAST ROAD, JOIN UMGENI ROAD TURN LEFT TO ARGYLE ROAD TURN RIGHT TO BRICKHILL ROAD JOIN POINT ROAD TURN RIGHT INTO FISHER STREET. INTO ALBERT STREET LEFT INTO CARLISTE STREET. LEFT INTO GREY STREET AND PROCEED TO THE RANK AND RETURN.

12.3 AVOCA HILLS - CITY MARKET VIA DUFFS ROAD/QUARRY HEIGHT.

> FROM AVOCA HILLS DR LEFT QUEEN NANDI DRIVE RIGHT QUARRY HEIGHTS DR TURN AROUND ON QUARRY HEIGHTS DRIVE TURN RIGHT TO QUEEN NANDI DR. TURN RIGHT TO NORTH COAST ROAD, JOIN UMGENI ROAD JOIN SOLDIERS WAY, RIGHT INTO QUEEN STREET INTO ALBERT STREET, RIGHT INTO VICTORIA STREET, LEFT INTO FIELD STREET, INTO ALBERT STREET, LEFT INTO CARLISE STREET, LEFT INTO GREY STREET AND PROCEED TO THE RANK AND RETURN.

12.4 AVOCA HILLS TO CITY MARKET VIA DUFFS / QUARRY ROAD

> FROM QUARRY HEIGHTS DR LEFT QUEEN NANDI DRIVE RIGHT JOIN AVOCA HILLS DR TURN RIGHT P577 RIGHT M25/ KWAMASHU HIGHWAY JOIN NORTH COAST ROAD JOIN UMGENI ROAD JOIN SOLDIERS WAY TURN RIGHT TO LEOPOLD STREET TURN RIGHT TO WARWICK AVENUE, CENTENARY ROAD, RIGHT CARLISE STREET, RIGHT INTO GREY STREET AND PROCEED TO THE TAXI RANK.

RETURN ROUTE:

FROM GREY STREET TAXI RANK INTO LEPOLD STREET AND PROCEED AS PER THE DESCRIBED ABOVE.



GAZETTE

LGKZNG48-2019-MAR

**REGION: ALL** 

1) **Application Number: APP0109076** 

Applicant: WS MBATHA ID NO. 7001015568083

Association: AVOCA-HILLS DUFFS ROAD TAXI

ASSOCIATION

Existing Licence Holder: NOT APPLICABLE

**ID NO. NOT APPLICABLE** 

2) Gazette Number: LGKZNG48-2019-MAR

4) **Applicant Address:** 20 POMER GRANITE ROAD **AVOCA HILLS DURBAN** 

**Existing Licence Holder Address:** 6)

NOT APPLICABLE

4051

Type of application: NEW OPERATING LICENCE 7)

Vehicle Type: MINIBUS 11) Region: GREATER NORTH 8) **Operating Licence Number: NOTAVAILABLE** 

10) 1 X 15 (SEATED) + 0 (STANDING)

12.1 AVOCA HILLS TO PHOENIX

FROM AVOCA HILLS QUARRY HEIGHTS DR. LEFT QUEEN NANDI DRIVE, RIGHT AVOCA HILLS DRIVE, TURN RIGHT TO P577 BECOMING R102, TURN LEFT INTO PHOENIX HIGHWAY, RIGHT INTO PARTHETON STREET, LEFT INTO PANDORA STREET, AND PROCEED TO THE PHOENIX TAXI RANK AND RETURN.

12.2 AVOCA HILLS TO POINT ROAD

> FROM AVOCA HILLS DR LEFT QUEEN NANDI DRIVE RIGHT QUARRY HEIGHTS DR TURN AROUND QUARRY HEIGHTS TURN RIGHT TO QUEEN NANDI DR. TURN RIGHT TO NORTH COAST ROAD, JOIN UMGENI ROAD TURN LEFT TO ARGYLE ROAD TURN RIGHT TO BRICKHILL ROAD JOIN POINT ROAD TURN RIGHT INTO FISHER STREET. INTO ALBERT STREET LEFT INTO CARLISTE STREET. LEFT INTO GREY STREET AND PROCEED TO THE RANK AND RETURN.

12.3 AVOCA HILLS - CITY MARKET VIA DUFFS ROAD/QUARRY HEIGHT.

> FROM AVOCA HILLS DR LEFT QUEEN NANDI DRIVE RIGHT QUARRY HEIGHTS DR TURN AROUND ON QUARRY HEIGHTS DRIVE TURN RIGHT TO QUEEN NANDI DR. TURN RIGHT TO NORTH COAST ROAD, JOIN UMGENI ROAD JOIN SOLDIERS WAY, RIGHT INTO QUEEN STREET INTO ALBERT STREET, RIGHT INTO VICTORIA STREET, LEFT INTO FIELD STREET, INTO ALBERT STREET, LEFT INTO CARLISE STREET, LEFT INTO GREY STREET AND PROCEED TO THE RANK AND RETURN.

12.4 AVOCA HILLS TO CITY MARKET VIA DUFFS / QUARRY ROAD

> FROM QUARRY HEIGHTS DR LEFT QUEEN NANDI DRIVE RIGHT JOIN AVOCA HILLS DR TURN RIGHT P577 RIGHT M25/ KWAMASHU HIGHWAY JOIN NORTH COAST ROAD JOIN UMGENI ROAD JOIN SOLDIERS WAY TURN RIGHT TO LEOPOLD STREET TURN RIGHT TO WARWICK AVENUE, CENTENARY ROAD, RIGHT CARLISE STREET, RIGHT INTO GREY STREET AND PROCEED TO THE TAXI RANK.

RETURN ROUTE:

FROM GREY STREET TAXI RANK INTO LEPOLD STREET AND PROCEED AS PER THE DESCRIBED ABOVE.

4)

8)



**GAZETTE** 

LGKZNG48-2019-MAR

**REGION: ALL** 

1) Application Number: APP0109246

Applicant: MV SOSIBO ID NO. 7507235353080

Association: BULWER & DONNYBROOK TAXI

ASSOCIATION

3)

5) Existing Licence Holder: NOT APPLICABLE

**ID NO. NOT APPLICABLE** 

6) Existing Licence Holder Address:

Gazette Number: LGKZNG48-2019-MAR

**Operating Licence Number: NOTAVAILABLE** 

NOT APPLICABLE

**Applicant Address:** 

**PO BOX 260** 

3237

DONNYBROOK KWA-ZULU NATAL

7) Type of application: NEW OPERATING LICENCE

**10)** 1 X 0 (SEATED) + 15 (STANDING)

9) Vehicle Type: MINIBUS

11) Region: SISONKE

**12.1** BULWER TO PIETERMARITZBURG.

INBOUND: FROM BULWER.

ROUTE: MR7, MOSES MABHIDA (EDENDALE) ROAD, LANGALIBALELE (LONGMARKET) STREET, RETIEF STREET, PIETERMARITZ STREET, HAVELOCK STREET TO BAVERSTOCK TAXI TERMINAL-OFF

PINE/HAVELOCK (KPC0037).

OUTBOUND: FROM BAVERSTOCK TAXI TERMINAL-OFF PINE/HAVELOCK (KPC0037). ROUTE -PASSING: HAVELOCK STREET,PINE STREET,MOSES MABHIDA(EDENDALE) ROAD, MR7 TO

BULWER.

12.2 DONNYBROOK TO PIETERMARITZBURG

**INBOUND** 

FROM: DONNYBROOK, ROUTE - PASSING: (MR23), MR7, MOSES MABHIDA (EDENDALE) ROAD, LANGALIBALELE (LONGMARKET) STREET,RETIEF STREET, PITERMARITZ STREET, HAVELOCK STREET TO BAVERSTOCK TAXI TERMINAL-OFF PINE/HAVELOCK (KPC0037).

OUTBOUND:

FROM: BAVERSTOCK TAXI TERMINAL-OFF PINE/HAVELOCK (KPC0037), ROUTE - PASSING:HAVELOCK STREET, PINE STREET, MOSES MABHIDA (EDENDALE) ROAD, MR7, (MR23) TO DONNYBROOK.

12.3 DONNYBROOK TO CREIGHTON.

INBOUND: FROM DONNYBROOK

ROUTE - PASSING: MR23,MR8,P246 TO CREIGHTON.

OUTBOUND: FROM UNDERBERG

ROUTE - PASSING: P246, MR8,P89,MR23 TO BULWER.

12.4 CENTECOW MISSION TO IXOPO.

INBOUND FROM: CENTECOW MISSION ROUTE - PASSING: D1349, D1345, P427,MR8, MR23

TO IXOPO.

OUTBOUND: FROM: IXOPO ROUTE - PASSING: MR23, MR8,P427,D1345,D1349

TO CENTOCOW MISSION.



LGKZNG48-2019-MAR

**REGION: ALL** 

## 12.5 BULWER TO DURBAN

INBOUND FROM: BULWER, ROUTE - PASSING: D782,MR23, MR7, MOSES MABHIDA (EDENDALE) ROAD, ARCHIE GUMEDE (NEWPORT) ROAD, GLADYS MANZI (MURRAY) ROAD, CB DOWNES, MARKET, N3, M13, OLD MAIN ROAD, CROMPTON ROAD, M13, N3 TO DURBAN.

#### OUTBOUND:

FROM: DURBAN ROUTE - PASSING: N3, MARKET ROAD, CB DOWNES, GLADYS MANZI (MURRAY)ROAD, ARCHIE GUMEDE (NEWPRT), MOSES MABHIDA (EDENDALE) ROAD, MR7, MR23,D782 TO BULWER.

#### RESTRICTIONS:

IN PINETOWN, ONLY OFF-LOADING OF PASSENGERS IS PERMITTED. THE LOADING OF PASSENGERS IN PINETOWN IS NOT PERMITTED.

#### 12.6 BULWER TO UNDERBERG

INBOUND FROM: BULWER ROUTE - PASSING: MR7.P126 TO UNDERBERG.

OUTBOUND FROM: UNDERBERG ROUTE - PASSING: P126,MR7 TO BULWER.

## 12.7 BULWER TO HLANGANANI.

INBOUND: FROM BULWER

ROUTE: MR23, MR7, D1220, MR7, P419, D1208, RETURN P419, D1208, TO HLANGANANI.

#### OUTBOUND: FROM HLANGANANI

ROUTE - PASSING: P419, MR7 D1220, RETURN D1220, MR7, MR23 TO BULWER.

## 12.8 BULWER TO IXOPO.

INBOUND FROM: BULWER ROUTE - PASSING: MR7, MR23 TO IXOPO.

OUTBOUND FROM: IXOPO ROUTE - PASSING: MR23,MR7 TO BULWER.

## 12.9 CENTECOW TO PIETEMARITZBURG.

INBOUND: FROM CENTECOW MISSION.

ROUTE - PASSING: (D1349, D1345, P427, P422), MR7 MOSES MABHIDA

(EDENDALE)ROAD,LANGALIBALELE (LONGMARKET) STREET, RETIEF STREET,PIETERMARITZ STREET,HAVELOCK STREET TO (DESTINATION): BAVERSTOCK TAXI TERMINAL- OFF PINE/HAVELOCK (KPC0037).

(KPC0037).

OUTBOUND: FROM BAVERSTOCK TAXI TERMINAL-OFF PINE/HAVELOCK (KPC0037).

ROUTE - PASSING: HAVELOCK STREET, PINE STREET, MOSES MABHIDA (EDENDALE) ROAD, MR7,

(P422, P427, D1345, D1349) TO CENTECOW MISSION.



LGKZNG48-2019-MAR

**REGION: ALL** 

**Application Number: APP0109325** 

3) **Applicant:** ZJ MNDAWENI ID NO. 6210200626082

Association: KLIPRIVER TAXI ASSOCIATION

**Existing Licence Holder: NL MAGUDULELA** 

ID NO. 4105060248088

2) Gazette Number: LGKZNG48-2019-MAR

4) **Applicant Address:** PO BOX 2383 LADYSMITH

3370

6) **Existing Licence Holder Address:** 

17/18 FLAMINGO BUILDING

MAMELODI EAST **MAMELODI GAUTENG** 0122

Type of application: DECEASED TRANSFER 7)

8) Operating Licence Number: LKNKZN019874

9) Vehicle Type: NOT AVAILABLE

**10)** 1 X 13 (SEATED) + 0 (STANDING)

11) Region: UTHUKELA

STEADVILLE TO LADYSMITH / LYELL STREET TAXI RANK 12.1

INBOUND.

FROM STEADVILLE TAXI RANK AT MADIBA STREET, JOIN CEMETRY ROAD, TURN LEFT TO ILIING ROAD, OFF AND LOAD PASSENGERS, TURN RIGHT TO ALFRED STREET, TURN LEFT TO CRAWSHAW ROAD, JOIN LYELL STREET, TURN LEFT TO LYELL STREET TAXI RANK.

OUTBOUND.

FROM LYELL STREET TAXI RANK, TURN LEFT TO QUEEN STREET, TURN RIGHT TO LYELL STREET, JOIN CRAWSHAW ROAD, TURN RIGHT TO ALFRED STREET, TURN LEFT TO ILLING ROAD, OFF LOAD AND LOAD PASSENGERS, TURN RIGHT TO CEMETERY ROAD, JOIN MADIBA ROAD AT STEADVILLE TAXI RANK

12.2 FROM KLIPRIVER TAXI RANK TO POINTS WITHIN THE PROVINCE OF KWAZULU-NATAL ONLY. NO PICKING UP OR SETTING DOWN OF PASSENGERS EN ROUTE.



LGKZNG48-2019-MAR

**REGION: ALL** 

## 12.3 | CONDITIONS/RESTRICTIONS

PASSENGERS MAY BE PICKED UP AND/OR SET DOWN ONLY AT DESIGNATED TAXI RANK OR TAXI STOP, WHICH SHALL EXCLUDE BUS STOPS.

ON THE INBOUND TRIP TO DURBAN, NEWCASTLE, DUNDEE, COLENSO, GREYTOWN NO PASSENGERS MAY BE PICKED UP ENROUTE FROM LEAVING THE MAGISTERIAL OF KLIPRIVER UNTIL REACHING THE DESTINATION RANK.

ON THE RETURN TRIP TO KKLIPRIVER, NO PASSENGERS MAY BE SET DOWN UNTIL REACHING THE MAGISTERIAL DISTRICT OF KLIPRIVER.

ENTRY OR RANKING ON PRIVATE PROPERTY IS NOT PERMITTED WITHOUT PERMISSION OF THE LANDLORD, A COPY OF WHICH MUST BE SUPPLIED TO THE BOARD BEFORE ISSUE OPERATING LICENCE.

WITHOUT HAVING ENTERED INTO AN AGREEMENT WITH OTHER OPERATORS ON A COMMON ROUTE, AS CONTEMPLATED BY SECTION 88 (2) (B) OF ACT 22 OF 2000, THE PICKING UP OR SETTING DOWN OF PASSENGERS ON SUCH ROUTE IS NOT PERMITTED. A COPY OF SUCH AGREEMENT MUST BE SUPPLIED TO THE BOARD.

AT RANKS, WHETHER ON -STREET OR OFF-STREET, ONLY THE TAXIS THAT CAN BE ACCOMMODATED IN THE DEMARCATED AREA MAY OCCUPY THE RANK, EXCESS VEHICLES MUST HOLD ELSEWHERE AT DESIGNATED HOLDING AREAS.

RANK PERMITS OR LETTERS OF AUTHORITY MUST BE PRODUCED IN RESPECT OF ALL RANKS IN MUNICIPAL ARREARS, IN PARTICULAR MAJOR TOWNS AND CITIES.

THE ALLOCATION OF ANY ROUTE OR PORTION OF A ROUTE IS SUBJECT TO THE CONDITION THAT IT HAS BEEN APPROVED AND ALLOCATED IN GOOD FAITH AND THAT SUCH ROUTE WILL BE INVALID SHOULD IT TRANSPIRE THAT THE ROUTE OR PORTION THEREOF WILL, OR HAS CAUSED CONFLICT DUE TO IT HAVING BEEN APPROVED BASED ON INCORRECT OR FALSE INFORMATION SUPPLIED TO THE BOARD OR AS A RESULT OF AN ERROR. IN SUCH INSTANCE THE OPERATING LICENCE MUST BE RETURNED TO THE BOARD FOR CORRECTION.

THE VEHICLE MUST BE COVERED BY MOTOR VEHICLE INSURANCE AS WELL AS PERSONAL LIABILITY INSURANCE.



LGKZNG48-2019-MAR

**REGION: ALL** 

1) **Application Number: APP0109328** 

> **Applicant: SN MADONSELA** ID NO. 6402225321084

3)

9)

**Association: DUNDEE TRANSPORT ASSOCIATION** 

2) Gazette Number: LGKZNG48-2019-MAR

4) Applicant Address: P.O BOX 1264

**DUNDEE** 

3000

5) Existing Licence Holder: NOT APPLICABLE

**ID NO. NOT APPLICABLE** 

6) **Existing Licence Holder Address:** 

**Operating Licence Number:** 

NOT APPLICABLE

Type of application: NEW OPERATING LICENCE 7)

LGKZN0203000261

11) Region: UMZINYATHI

1 X 15 (SEATED) + 0 (STANDING) 10)

#### 12.1 **DUNDEE TO NQUTU**

Vehicle Type: MINIBUS

FROM DUNDEE TAXI RANK TURN RIGHT INTO SMITH STREET, PROCEED ALONG SMITH STREET, TURN RIGHT INTO VICTORIA STREET (R68), PROCEED ALONG VICTORIA STREET (R68), FOLLOW R68/R33, TURN RIGHT INTO R68 FOLLOW R68 TO NQUTHU, TURN RIGHT AT NQUTHU (R68/P54), ACROSS P54 INTO P36/2, PROCEED ALONG P36/2 TURN LEFT INTO NQUTU TAXI RANK, OFFLOAD, LOAD AND ALONG THE FORWARD ROUTE IN REVERSE.

#### CONDITIONS / RESTRICTIONS

THE PICKING UP AND SETTING DOWN OF PASSENGERS ON THIS ROUTE MUST BE CONDUCTED STRICTLY AND IN ACCORDANCE WITH AGREEMENT BETWEEN DUNDEE TAXI ASSOCIATION AND NQUTHU TAXI ASSOCIATION DATED 2006. 01. 03.

THE ROUTE MAY ONLY BE ALLOCATED TO THOSE MEMBERS AND VEHICLE FOR WHICH SPECIFICALLY APPLICATION HAVE BEEN MADE AND APPROVED BY THE BOARD.

#### 12.2 **DUNDEE TO ANNIEVILLE**

## AI TFRANTIVE 1

FROM DUNDEE TAXI RANK TURN RIGHT INTO SMITH STREET, PROCEED ALONG SMITH STREET, TURN RIGHT INTO VICTORIA STREET (R68), PROCEED ALONG VICTORIA STREET (R68), TURN RIGHT INTO KARL LANDMAN STREET, PROCEED ALONG KARL LANDMAN STREET, FOLLOW R68 TURN RIGHT INTO R621 PROCEED ALONG R621 TO HATTINGSPRUIT, FOLLOW R621 TO DANNHAUSER, FOLLOW R621, TURN RIGHT INTO P38, PROCEED ALONG P38 TO ANNIEVILLE, KWAMDAKANE TAXI RANK, OFFLOAD, LOAD AND RETURN ALONG THE FORWARD ROUTE IN REVERSE.

CONDITIONS: NO PICK UP ALLOWED AT ANNIVILLE AS PER THE INSTRUCTION OF DUNDEE TAXI ASSOCIATION.

## **ALTERNATIVE 2**

FROM DUNDEE TAXI RANK TURN RIGHT INTO SMITH STREET, PROCEED ALONG SMITH STREET, TURN RIGHT INTO VICTORIA STREET (R68), PROCEED ALONG VICTORIA STREET (R68), TURN LEFT INTO BROWNING STREET, PROCEED ALONG BROWNING STREET, TURN RIGHT INTO UNION STREET, PROCEED ALONG UNION STREET, TURN LEFT INTO ARGYLL STREET, PROCEED ALONG ARGYLL STREET TO P272 FOLLOW P272 TO ANNIEVILLE, KWAMDAKANE TAXI RANK, OFFLOAD, LOAD AND RETURN ALONG FORWARD ROUTE IN REVERSE.



LGKZNG48-2019-MAR

**REGION: ALL** 

## 12.3 DUNDEE TO GERMISTON

ALTERNATIVE 1 FROM DUNDEE TAXI RANK TURN RIGHT INTO SMITH STREET, PROCEED ALONG SMITH STREET, TURN RIGHT INTO VICTORIA STREET (R68), PROCEED ALONG VICTORIA STREET (R68), TURN RIGHT INTO KARL LANDMAN STREET, PROCEED ALONG KARL LANDMAN STREET (R68), FOLLOW R68, TURN RIGHT INTO R621, FOLLOW TO N11 TO HATTINGSPRUIT, FOLLOW R621 TO DANNHAUSER, FOLLOW R621 TO N11, TURN RIGHT INTO N11, FOLLOW N11 TO NEWCASTLE, PROCEED THOUGH NEWCASTLE TURN LEFT INTO R34 TOWARD (MEMEL), PROCEED ALONG R34 TO MEMEL, FOLLOW R34 TO VREDE, FOLLOW R34 TO CORNELIA (R103), FOLLOW R103, FOLLOW R103 TO VILLIERS, PROCEED ALONG R103 AND TURN RIGHT INTO N3, FOLLOW N3 TO HEIDELBERG, PROCEED AND ALONG N3 TO VOSLOORUS, PROCEED WITH N3 OFF RAMP INTO BARRY MARAIS ROAD (R21/MET43), PROCEED TO BOKSBURG/VOSLOORUS TAXI RANK PROCEED ALONG BARRY MARAIS ROAD (R21/MET43) ON RAMP, INTO N3, PROCEED WITH N3, TO N17 OFF RAMP INTO OLIVIER ROAD (M53), PROCEED WITH M53 TO GERMISTON RAILWAY STATION TAXI RANK, OFFLOAD, LOAD AND RETURN ALONG THE FORWARD ROUTE IN REVERSE.

ALTERNATIVE FROM DUNDEE TAXI RANK PROCEED AS PER ROUTE 14.1 ABOVE UP TO NEWCASTLE. BYPASS NEWCASTLE AND PROCEED ALONG N11 TO VOLKSRUS INTO LAINGSNEK STREET, PROCEED ALONG LAINGSNEK STREET, TURN LEFT INTO JOUBERT STREET, PROCEED ALONG JOUBERT STREET, TURN RIGHT INTO DAN PIENAAR STREET (R543), PROCEED ALONG DAN PIENAAR STREET, TURN RIGHT INTO R23, FOLLOW R23 TO STANDERTON (BOTHA STREET), PROCEED ALONG BOTHA STREET, TURN LEFT INTO LOMBAARD STREET, PROCEED ALONG LOMBAARD STREET, TURN LEFT INTO KROG STREET, PROCEED ALONG KROG STREET, EXIT STANDERTON ON R23, FOLLOW R23 PAST GREYLINGSTAD, FOLLOW R23 PAST BALFOUR, FOLLOW R23 TO HEIDELBERG, AT HEIDELBERG TURN RIGHT INTO N3 TOWARDS JOHANNESBURG, FOLLOW N3 TO VOSLOORUS, PROCEED WITH N3 OFF RAMP INTO BARRY MARAIS ROAD (R21/MET43), PROCEED TO BOKSBURG/VOKSLOORUS TAXI RANK, PROCEED ALONG BARRY MARAIS ROAD (R21/MET43), ONRAMP INTO N3, PROCEED WITH N3 TO N17 INTERCHANGE, PROCEED WITH N3 RIGHT TO GERMISTON (N17 EAST), PROCEED WITH N17 OFF RAMP INTO OLIVIER ROAD (M53), PROCEED WITH M53 TO GERMISTON RAILWAY STATION TAXI RANK, OFFLOAD, LOAD AND RETURN ALONG THE FORWARD ROUTE IN REVERSE.

# 12.4 DUNDEE TO POMEROY (VIA HELPMEKAAR)

FROM DUNDEE TAXI RANK TURN RIGHT INTO SMITH STREET, PROCEED ALONG SMITH STREET, TURN RIGHT INTO VICTORIA STREET (R68), PROCEED ALONG VICTORIA STREET, LEFT INTO WILSON STREET (R33), PROCEED ALONG WILSON STREET, FOLLOW R33 TO HELPMEKAAR, FOLLOW R33 TO POMEROY, TURN INTO SHEPSTONE STREET, PROCEED ALONG SHEPSTONE STREET, TURN LEFT INTO POMEROY TAXI RANK AND RETURN ALONG THE FORWARD ROUTE IN REVERSE.

## 12.5 DUNDEE TO DANNHAUSER

FROM DUNDEE TAXI RANK TURN RIGHT INTO SMITH STREET, PROCEED ALONG SMITH STREET, TURN RIGHT INTO VICTORIA STREET (R68), PROCEED ALONG VICTORIA STREET (R68), TURN INTO KARL LANDMAN, PROCEED ALONG KARL LANDMAN STREET, FOLLOW R68 TURN RIGHT INTO R621, PROCEED ALONG R621 TO HATTINGSPRUIT, FOLLOW R621 TO DANNHAUSER, ACROSS THE BRIDGE INTO DANNHAUSER, TURN LEFT INTO MAIN STREET (R204) AND PROCEED TO DANNHAUSER TAXI RANK, OFF LOAD AND RETURN ALONG THE FORWARD ROUTE IN REVERSE.

## 12.6 DUNDEE TO LADYSMITH

FROM DUNDEE TAXI RANK TURN RIGHT INTO SMITH STREET, PROCEED ALONG SMITH STREET, TURN RIGHT INTO VICTORIA STREET (R68), PROCEED ALONG VICTORIA STREET (R68), TURN RIGHT INTO KARL LANDMAN STREET, PROCEED ALONG KARL LANDMAN STREET, TURN LEFT INTO R614, PROCEED ALONG R614, TURN LEFT INTO R602, PROCEED ALONG R602, TURN LEFT INTO N11, FOLLOW N11 TO LADYSMITH, PROCEED ALONG N11 STRAIGHT TO NEWCASTLE ROAD, PROCEED ALONG NEWCASTLE ROAD, TURN LEFT INTO WILLIS STREET, PROCEED WILLIS STREET, TURN RIGHT INTO ILLING STREET TAXI RANK, OFFLOAD ONLY. PROCEED ALONG ILLING STREET, TURN RIGHT INTO ALFRED STREET, TURN LEFT INTO CROWSHAW ROAD, PROCEED ALONG CROWSHAW ROAD, STRAIGHT INTO LYELL ROAD, PROCEED ALONG LYELL ROAD, AND TURN LEFT INTO LADYSMITH TAXI RANK, OFFLOAD, LOAD AND RETURN ALONG THE FORWARD ROUTE IN REVERSE.



LGKZNG48-2019-MAR

**REGION: ALL** 

## **12.7** DUNDEE TO SITHEMBILE TOWNSHIP, GLENCOE

FROM DUNDEE TAXI RANK TURN RIGHT INTO SMITH STREET, PROCEED ALONG SMITH STREET, TURN RIGHT INTO VICTORIA STREET (R68), PROCEED ALONG VICTORIA STREET (R68), TURN RIGHT INTO KARL LANDMAN STREET, PROCEED ALONG KARL LANDMAN STREET, TURN LEFT INTO R614, PROCEED ALONG R614 INTO GLENCOE, TURN LEFT INTO BIGGAR STREET OR UITHOEK STREET, ACROSS MAIN STREET TO SITHEMBILE, OFFLOAD, LOAD AND RETURN ALONG THE FORWARD ROUTE IN REVERSE.

#### 12.8 DUNDEE TO NKANDLA

FROM DUNDEE TAXI RANK TURN RIGHT INTO SMITH STREET, PROCEED ALONG SMITH STREET, TURN RIGHT INTO VICTORIA STREET (R68), PROCEED ALONG VICTORIA STREET (R68), FOLLOW R68/R33, TURN RIGHT INTO R68 FOLLOW R68 TO NQUTHU, TURN RIGHT AT NQUTHU (R68), RIGHT INTO P50/3, PROCEED ALONG P50/3 TO NKANDLA TAXI RANK, OFFLOAD, LOAD, AND RETURN ALONG THE FORWARD ROUTE IN REVERSE.

#### **12.9** DUNDEE TO JOHANNESBURG:

ALTERNATIVE ROUTE 1: FROM DUNDEE TAXI RANK TURN PROCEED AS PER ROUTE ABOVE UP TO N3 AT HEIDELBERG, FOLLOW N3 TO JOHANNESBURG, TURN RIGHT INTO M2, PROCEED WITH M2 OFFRAMP INTO SIEMERT ROAD (M31), PROCEED WITH SIEMERT ROAD, INTO END STREET, PROCEED WITH END STREET OFFRAMP INTO ANDERSON STREET, PROCEED WITH ANDERSON STREET, TURN RIGHT INTO NUGGET STREET, TURN LEFT INTO COMMISSIONER STREET (R24), TURN RIGHT INTO RISSIK STREET (M9), TURN RIGHT INTO DE VILLIERS STREET, TURN LEFT INTO WANDERERS STREET, TURN LEFT INTO NOORD STREET (JOHANNESBURG RAILWAY TAXI RANK), OFFLOAD, LOAD AND RETURN ALONG THE FORWARD ROUTE IN REVERSE.

ALTERNATIVE ROUTE 2: FROM DUNDEE TAXI RANK PROCEED AS PER ROUTE ABOVE UP TO N3 AT HEIDELBERG. AT HEIDELBERG TURN RIGHT INTO N3 TOWARDS JOHANNESBURG, FOLLOW N3 TO JOHANNESBURG, TURN RIGHT INTO M2, PROCEED WITH M2 OFFRAMP INTO SIEMERT ROAD (M31), PROCEED WITH SIEMERT ROAD, INTO END STREET, INTO ANDERSON STREET, TURN RIGHT INTO NUGGET STREET, TURN RIGHT INTO COMMISSIONER STREET (R24), TURN RIGHT INTO RISSIK STREET (M9), TURN RIGHT INTO DE VILLIERS STREET, TURN LEFT WANDERERS STREET, TURN LEFT INTO NOORD STREET (JOHANNESBURG RAILWAY STATION TAXI RANK), OFFLOAD, LOAD AND RETURN ALONG FORWARD ROUTE REVERSE.

## 12.10 DUNDEE TO PIETERMARITZBURG

FROM DUNDEE TAXI RANK TURN RIGHT INTO SMITH STREET, PROCEED ALONG SMITH STREET, TURN RIGHT INTO VICTORIA STREET (R68), PROCEED ALONG VICTORIA STREET (R68), TURN RIGHT INTO KARL LANDMAN STREET, PROCEED ALONG KARL LANDMAN, TURN LEFT INTO R614, PROCEED ALONG R614, TURN LEFT INTO R602, FOLLOW R602 TO WASBANK, FOLLOW R602 TO WESSESNEK, FOLLOW R602 TO ELANDSLAAGTE, PROCEED ALONG R602, TURN LEFT INTO N11, FOLLOW N11 TO LADYSMITH, TURN LEFT INTO P32, TURN RIGHT INTO P325, PROCEED TO P544, PROCEED TO COLENSO, BYPASSING COLENSO, TURN LEFT INTO R103, PROCEED TO FRERE, TURN LEFT INTO N3, PROCEED WITH N3 TO PIETERMARITZBURG, TURN RIGHT AT BHAMBATHA (GREYTOWN ROAD) INTO CHURCH STREET, TURN LEFT INTO MASUKWANA (EAST STREET), TURN RIGHT INTO JABU NDLOVU (LOOP STREET), TURN RIGHT INTO BOSHOFF STREET, TURN LEFT INTO PIET-MARITZ STREET, TURN LEFT INTO PINE (KPC0031).

#### ALTERNATIVE:

NEW GREYTOWN ROAD LEFT INTO BHAMBATHA (GREYTOWN ROAD) INTO CHURCH STREET, LEFT INTO MASUKWANA (EAST STREET), RIGHT INTO JABU NDLOVU (LOOP) STREET, RIGHT INTO BOSHOFF STREET, LEFT INTO PIET- MARITZ STREET, LEFT INTO PINE STREET, TO CHURCH STREET TERMINAL NO1 (CHURCH / PINE) (KPC0031), AND RETURN INTO CHURCH STREET, LEFT INTO WEST STREET, RIGHT INTO BERG STREET, RIGHT INTO EAST STREET, LEFT INTO CHURCH STREET BECOMING OLD GREYTOWN ROAD AND PROCEED ALONG THE REMAINDER OF THE FORWARD ROUTE IN REVERSE.

## 12.11 DUNDEE TO PEACEVALE/FORESTDALE

FROM DUNDEE TAXI RANK TURN RIGHT INTO SMITH STREET, PROCEED ALONG SMITH STREET, TURN RIGHT INTO VICTORIA STREET (R68), TURN RIGHT INTO HAJEE JAMAL STREET, PROCEED ALONG HAJEE JAMAL STREET, AND TURN RIGHT INTO PEACEVALE, OFFLOAD AND LOAD. PROCEED WITH HAJEE JAMAL STREET INTO FORESTDALE, OFFLOAD, LOAD. FROM FORESTDALE TURN RIGHT INTO COMMERCIAL STREET, PROCEED ALONG COMMERCIAL STREET STRAIGHT INTO WILSON STREET, PROCEED ALONG WILSON STREET, TURN RIGHT INTO VICTORIA STREET (R68), PROCEED ALONG VICTORIA STREET (R68), AND TURN LEFT INTO TAXI RANK.



LGKZNG48-2019-MAR

**REGION: ALL** 

## 12.12 DUNDEE TO PEACEVALE / FORESTDALE

FROM DUNDEE TAXI RANK TURN RIGHT INTO SMITH STREET, PROCEED ALONG SMITH STREET, TURN LEFT INTO VICTORIA STREET (R68), TURN LEFT INTO BROWNING STREET, AND PROCEED ALONG BROWNING STREET STRAIGHT INTO MPATI ROAD, OFFLOAD, LOAD. FROM MPATI ROAD TURN RIGHT INTO UNION STREET, PROCEED ALONG UNION STREET, TURN LEFT INTO KARL LANDMAN STREET TO PICK N PAY CENTRE, OFFLOAD, LOAD. PROCEED ALONG KARL LANDMAN STREET, TURN LEFT INTO BEACONSFIELD STREET TO SPAR, OFFLOAD, LOAD.

#### 12.13 DUNDEE TO EMPANGENI

FROM DUNDEE TAXI RANK TURN RIGHT INTO SMITH STREET, PROCEED ALONG SMITH STREET, TURN RIGHT INTO VICTORIA STREET (R68), PROCEED ALONG VICTORIA STREET (R68), FOLLOW R68/R33, TURN RIGHT INTO R68, FOLLOW R68 TO NQUTHU, PROCEED ALONG R68 TO BABANANGO, FOLLOW R68 UP TO R34, TURN RIGHT INTO R34, FOLLOW R34 TO MELMOTH, FOLLOW R34 TO NKWALENI, TURN LEFT TOWARDS EMPANGENI (R34), PROCEED ALONG R34 TO EMPANGENI, STRAIGHT INTO MAIN ROAD, TURN RIGHT INTO WEIGHTMAN STREET TAXI RANK, OFFLOAD, LOAD AND RETURN ALONG THE FORWARD ROUTE IN REVERSE.

## ALTERNATIVE

FROM DUNDEE TAXI RANK TURN RIGHT INTO SMITH STREET, PROCEED ALONG SMITH STREET, TURN LEFT INTO VICTORIA STREET (R68), PROCEED ALONG VICTORIA STREET (R68), FOLLOW R68/R33 TO VRYHEID, TURN RIGHT INTO VRYHEID BYPASS (R34) PROCEED ALONG R34 TOWARDS ULUNDI (R34), INTO R66, AND PROCEED TO ULUNDI TAXI RANK, OFFLOAD ONLY. FROM ULUNDI TAXI RANK RETURN TO R34, FOLLOW R34 TO MELMOTH, FOLLOW R34 TO NKWALENI, TURN LEFT TOWARDS EMPANGENI (R34), PROCEED ALONG R34 TO EMPANGENI STRAIGHT INTO MAIN ROAD, TURN RIGHT INTO WEIGHTMAN STREET TAXI RANK, OFFLOAD, LOAD AND RETURN ALONG THE FORWARD ROUTE IN REVERSE.

## 12.14 DUNDEE TO DURBAN ALTERNATIVE ROUTE

FROM DUNDEE TAXI RANK FOLLOW ROUTE UP TO THE N3, PROCEED WITH N3 TO CATO RIDGE, ALONG N3 OFF RAMP INTO M13, PROCEED WITH OLD MAIN ROAD (M31), TURN RIGHT INTO MOODLE STREET PINETOWN, AND OFFLOAD ONLY. PROCEED WITH MOODLE STREET, TURN RIGHT INTO OLD MAIN ROAD M31, PROCEED WITH OLD MAIN ROAD, TURN RIGHT INTO STAPPLETON ROAD (M5) PROCEED WITH STAPPLETON ROAD (M5), TURN LEFT INTO J. S. MARWICK HIGHWAY (M13), PROCEED WITH J. S. MARWICK HIGHWAY (M13) ONRAMP, INTO N3, PROCEED WITH N3 OFFRAMP INTO OLD DUTCH ROAD (M13), PROCEED WITH OLD DUTCH ROAD STRAIGHT INTO ALICE STREET, OFFLOAD ONLY AT YMCA. PROCEED WITH ALICE STREET (M4) TURN LEFT INTO ALBERT STREET, THEN UMGENI ROAD, TURN LEFT INTO CRABBLE STREET, TURN LEFT INTO OSBORNE STREET, OFFLOAD AND LOAD AND RETURN AS PER RETURN ROUTE BELOW AND THE REMAINDER OF THE FORWARD ROUTE IN REVERSE.

## ALTERNATIVE ROUTE

FROM DUNDEE TAXI RANK FOLLOW THE SAME ROUTE UP TO POMEROY, PROCEED TO TUGELA FERRY, PROCEED TO KEATS DRIFT, PROCEED TO GREYTOWN, PROCEED TO NEW HANOVER, AND PROCEED TO PIETERMARITZBURG, ENTERING ALONG NEW GREYTOWN ROAD, PROCEED WITH NEW GREYTOWN ROAD TO ONRAMP TO N3, PROCEED WITH N3, BYPASS CATO RIDGE, PROCEED ALONG N3- OFF RAMP INTO M13, LEFT INTO OLD MAIN ROAD (M31), PROCEED WITH OLD MAIN ROAD (M31), TURN RIGHT INTO MODDLE STREET PINETOWN, OFFLOAD ONLY. PROCEED WITH MOODLE STREET, TURN RIGHT INTO OLD MAID ROAD (M31), PROCEED WITH OLD MAIN ROAD M31, TURN RIGHT INTO STAPPLETON ROAD (M5) PROCEED WITH STAPPLETON ROAD (M5), TURN LEFT INTO J. S. MARWICK HIGHWAY (M13), PROCEED WITH J. S. MARWICK HIGHWAY (M13), INTO N3, PROCEED WITH N3 OFFRAMP INTO OLD DUTCH ROAD (M13), PROCEED WITH OLD DUTCH ROAD STRAIGHT INTO ALICE STREET, OFFLOAD ONLY AT YMCA. PROCEED WITH ALICE STREET (M4) TURN LEFT INTO ALBERT STREET, THEN INTO UMGENI ROAD, TURN LEFT INTO CRABBLE STREET, TURN LEFT INTO OSBORNE STREET TO OSBORNE TAXI RANK, OFFLOAD AND LOAD AND RETURN AS PER RETURN ROUTE AND THE REMAINDER OF THE FORWARD ROUTE IN REVERSE.

CONDITIONS/RESTRICTIONS NO PICKING UP OF PASSENGERS IS ALLOWED ON THE FORWARD JOURNEY, NO SETTING DOWN OF PASSENGERS IS PERMITTED ON THE RETURN JOURNEY BETWEEN DUNDEE AND DURBAN.

RETURN ROUTE FROM DURBAN TO DUNDEE FROM OSBOURNE STREET TAXI RANK INTO FIRST AVENUE JOIN EPSON ROAD, UMGENI ROAD INTO LEOPOLD STREET, CANONGATE ROAD, INTO THE WESTERN FREEWAY (N3) AND PROCEED ALONG N3 AND THE REMAINDER OF THE FORWARD ROUTE IN REVERSE.



LGKZNG48-2019-MAR

**REGION: ALL** 

### 12.15 DUNDEE TO SIBONGILE TOWNSHIP

FROM DUNDEE TAXI RANK TURN RIGHT INTO SMITH STREET, PROCEED ALONG SMITH STREET, PROCEED ALONG SMITH STREET, TURN RIGHT INTO VICTORIA STREET (R68), TURN LEFT INTO CONRHILL STREET, AND PROCEED ALONG CORNHILL STREET STRAIGHT INTO SIBONGILE. OFFLOAD, LOAD AND RETURN ALONG THE FORWARD ROUTE IN REVERSE.

## 12.16 DUNDEE TO RORKE'S DRIFT (VIA BON DOU/DE WAAL).

FROM DUNDEE TAXI RANK TURN RIGHT INTO SMITH STREET, PROCEED ALONG SMITH STREET, TURN RIGHT INTO VICTORIA STREET (R68), PROCEED ALONG VICTORIA STREET (R68), TURN LEFT INTO WILSON STREET (R33), PROCEED ALONG WILSON STREET, FOLLOW R33, TURN LEFT INTO P190 (VIA BON DOU) PROCEED ALONG P190 TO RORKE DRIFT, SHIYANE MISSION, OFF LOAD, LOAD AND RETURN ALONG THE FORWARD ROUTE IN REVERSAL.

#### 12.17 DUNDEE TO WASBANK

FROM DUNDEE TAXI RANK RIGHT INTO SMITH STREET, PROCEED ALONG SMITH STREET, TURN RIGHT INTO VICTORIA STREET (R68), PROCEED ALONG VICTORIA STREET (R68), FOLLOW P33-2, PROCEED ALONG P33-2 TO WASBANK, PROCEED ALONG P33-2, TURN LEFT INTO STATION STREET, WASBANK TAXI RANK, OFFLOAD, LOAD, RETURN ALONG THE FORWARD ROUTE IN REVERSE.

#### 12.18 DUNDEE TO VRYHEID

FROM DUNDEE TAXI RANK TURN RIGHT INTO SMITH STREET, PROCEED ALONG SMITH STREET, TURN LEFT INTO VICTORIA STREET (R68), PROCEED WITH R68/33 BECOMING R33, PROCEED WITH R33(P34-3) TO VRYHEID TOWN STRAIGHT INTO CHURCH STREET, TURN RIGHT INTO VRYHEID TAXI RANK, OFFLOAD ONLY. FROM VRYHEID TAXI RANK TURN LEFT INTO CHURCH STREET, PROCEED ALONG CHURCH STREET STRAIGHT INTO STRETCH CRESCENT, TURN LEFT INTO RAILWAY STATION TAXI RANK, AND OFFLOAD ONLY. FROM RAILWAY STATION TAXI RANK TURN RIGHT INTO STRECH CRESCENT, PROCEED INTO CHURCH STREET, TURN RIGHT INTO VRYHEID TAXI RANK, LOAD ONLY AND RETURN ALONG CHURCH STREET, INTO R33 AND PROCEED ALONG THE REMAINDER OF THE FORWARD ROUTE IN REVERSE

## 12.19 DUNDEE TO DUNDEE HOSPITAL

FROM DUNDEE TAXI RANK TURN RIGHT INTO SMITH STREET, PROCEED ALONG SMITH STREET, PROCEED ALONG SMITH STREET, TURN RIGHT INTO VICTORIA STREET (R68), TURN LEFT INTO CORPORATION STREET, PROCEED STRAIGHT INTO DUNDEE HOSPITAL, OFFLOAD, LOAD AND RETURN ALONG FORWARD ROUTE IN REVERSE.

## 12.20 DUNDEE TO STRATHMORE PARK

FROM DUNDEE TAXI RANK TURN RIGHT INTO SMITH STREET, PROCEED ALONG SMITH STREET, TURN RIGHT INTO VICTORIA STREET (R68), AND TURN RIGHT INTO STRATHMORE, OFFLOAD, LOAD AND RETURN ALONG FORWARD ROUTE IN REVERSE.

## 12.21 DUNDEE TO NEWCASTLE

FROM DUNDEE TAXI RANK TURN RIGHT INTO SMITH STREET, PROCEED ALONG SMITH STREET, TURN RIGHT INTO VICTORIA STREET (R68), PROCEED ALONG VICTORIA STREET (R68), TURN RIGHT INTO KARL LANDMAN STREET, PROCEED ALONG KARL LANDMAN, FOLLOW R68 TURN RIGHT INTO R621 PROCEED ALONG R621 TO HATTINGSPRUIT, FOLLOW R621 TO DANNHAUSER, FOLLOW R621 TO N11, TURN RIGHT INTO N11, FOLLOW N11 TO NEWCASTLE OFF RAMP, LEFT TO NEWCASTLE (ALLEN STREET), PROCEED ALONG ALLEN STREET TURN LEFT INTO TERMINUS STREET, PROCEED ALONG TERMINUS STREET, TURN RIGHT INTO NEWCASTLE TAXI RANK, OFFLOAD, LOAD AND RETURN ALONG THE FORWARD ROUTE IN REVERSE.



LGKZNG48-2019-MAR

**REGION: ALL** 

1) Application Number: APP0104774

**3) Applicant:** M NENE **ID NO.** 6012125458082

**Association: NOT AVAILABLE** 

5) Existing Licence Holder: NOT APPLICABLE

**ID NO. NOT APPLICABLE** 

2) Gazette Number: LGKZNG48-2019-MAR

4) Applicant Address: PO BOX 818

IXOPO 3276

6) Existing Licence Holder Address:

NOT APPLICABLE

7) Type of application: NEW OPERATING LICENCE 8) Operating Licence Number: NOTAVAILABLE

9) Vehicle Type: OTHER 10) 1 X 0 (SEATED)

11) Region: UMGUNGUNDLOVU

12.1 SCHOLARS AND THEIR PERSONAL EFFECTS:

ECHIBINI AREA TO LITTLE FLOWER HIGH SCHOOL

THE VEHICLE START AT ECHIBINI AREA THEN DRIVE TO ENTER TAR R55 AND PICK UP 1 LEARNER AT NENE RESIDENT THEN TURN LEFT TO PICK UP 2 LEARNER AT ZUMA RESIDENT DRIVE STRAIGHT PASS JILI TUCKHOP AND PICK UP 4 LEARNERS AT HLANGU RESIDENT THEN PROCEED TO D54 ROAD UNTIL CROSS ROAD THEN I TURN LEFT TO PICK UP 3 LEARNERS AT MHLABA RESIDENT PROCEED STRAIGHT PASS CHRIST KING HOSPITAL PICK UP 1 LEARNER AT CHILIZA RESIDENT AND THEN DRIVE BACK THE SAME ROUTE TO SINEVUSO PRIMARY SCHOOL AND DROP OF 5 LEARNERS AN THEN PROCEED STRAIGHT TO DROP OFF 5 LEARNERS AT LITTLE FLOWER HIGH SCHOOL.

GO BACK HOME AND PARK AND WAIT FOR SCHOOL TO DEPARTURE.

USE THE SAME ROUTE WHEN GOING TO PICK UP LEARNERS AND DROP THEM OFF AT THEIR

STATIONS.



LGKZNG48-2019-MAR

**REGION: ALL** 

1) Application Number: APP0104772

3) Applicant: PM NENE ID NO. 7204155763080

**Association: NOT AVAILABLE** 

5) Existing Licence Holder: NOT APPLICABLE

**ID NO. NOT APPLICABLE** 

2) Gazette Number: LGKZNG48-2019-MAR

4) Applicant Address: PO BOX 671 IXOPO 3276

6) Existing Licence Holder Address:

NOT APPLICABLE

7) Type of application: NEW OPERATING LICENCE 8) Operating Licence Number: NOTAVAILABLE

9) Vehicle Type: OTHER 10) 1 X 0 (SEATED)

11) Region: UMGUNGUNDLOVU

12.1 SCHOLARS AND THEIR PERSONAL EFFECTS: UFAFA AREA TO MARIATHAL HIGH SCHOOL

THE VEHICLE STARTS FROM HOME AT UFAFA AREA. THEN I PROCEED STRAIGHT ON A GRAVEL ROAD (UNNAMED) AND ENTER THANDABANTU ROAD WHICH IS RIGHT AHEAD. THEN I TAKE A RIGHT ON THANDABANTU ROAD AND ARRIVE AT KAHLONGWE TUCK SHOP AND I PICK UP 1 LEARNER. THEN I HEAD STRAIGHT AND ARRIVE AT A U-TURN AND DRIVE BACK ON THANDABANTU ROAD IN THE OPPOSITE DIRECTION. THEN I TAKE A RIGHT ON THANDABANTU ROAD AND ARRIVE AT NKUMANDENI HALL AND PICK UP 3 LEARNERS. THEN I PROCEED STARIGHT AND JOIN NGCOBO ROAD AND PICK UP 4 LEARNERS ALONGSIDE THE ROAD. THEN I PROCEED STRAIGHT AND TAKE A LEFT AND JOIN KHOKHOBA ROAD THEN PROCEED STRAIGHT AND ARRIVE AT NONKWENKANA HIGH SCHOOL AND DROP OFF 1 LEARNER. THEN I PROCEED STRAIGHT AND ARRIVE AT BHENSELA PRIMARY SCHOOL AND PICK UP 1 LEARNER. THEN I PROCEED STRAIGHT AND ARRIVE AT MTUNGWA AREA AND PICK UP 4 LEARNERS THEN PROCEED STRAIGHT TO JOIN CHIBINI ROAD. AFTER I JOIN CHIBINI ROAD I TAKE A LEFT AND JOIN R56 THEN PROCEED AND TAKE A RIGHT AND ARRIVE AT MARIATHAL HIGH SCHOOL AND DROP OFF 15 LEARNERS. THEN I PROCEED TO GO AND PICK UP MY SECOND LOAD. I TURN BACK FROM MARIATHAL AND HEAD BACK THE OPPOSITE WAY THEN I TAKE A RIGHT AND ENTER A GRAVEL ROAD THEN ARRIVE AT EMAKHOLWENI AREA AND PICK UP 15 LEARNERS. THEN I PROCEED TO JOIN R55 THEN TAKE A LEFT ON R55 THEN ARRIVE AT MARIATHAL HIGH SCHOOL TO DROP OFF THE LAST LOAD. THEN I GO BACK HOME AND WAIT FOR SCHOOL TO FINISH THEN IN THE AFTERNOON I TAKE THE SAME ROUTE TO FETCH LEARNERS FROM SCHOOL AND DROP THEM OFF AT THEIR STATIONS.



LGKZNG48-2019-MAR

**REGION: ALL** 

1) Application Number: APP0109329

3) Applicant: PL MIYA ID NO. 7611250905087

**Association:** KWANDENGEZI TAXI OWNERS

**ASSOCIATION** 

4) Applicant Address:

NO 463858 UMTHOMBOMUHLE ROAD

Gazette Number: LGKZNG48-2019-MAR

Operating Licence Number: LKNKZN0128433

CLIFFDALE HAMMERSDALE

3700

2)

8)

5) Existing Licence Holder: SN MIYA

**ID NO.** 7411245624087

6) Existing Licence Holder Address:

P.O.BOX 465 HAMMERSDALE

3700

7) Type of application: DECEASED TRANSFER AND NEW

OPERATING LICENCE

**10)** 1 X 9-16 (SEATED) + 0 (STANDING)

) Vehicle Type: MINIBUS TAXI

11) Region: DURBAN WEST

,

## 12.1 KWANDENGEZI TO PINETOWN

FROM KWANDENGEZI TAXI RANK IN TOM-TOM ROAD, RIGHT INTO AND ALONG OLD RICHMOND ROAD (MR518 WHICH BECOMES MR468), TURN LEFT INTO THE M1, PROCEED INTO AND ALONG RICHMOND ROAD, INTO WESTMEAD AND BACK INTO RICHMOND ROAD, INTO AND ALONG OLD MAIN ROAD, TURN RIGHT INTO ANDERSON STREET TAXI RANK IN PINETOWN, AND RETURN TO KWANDENGEZI TAXI RANK AND RETURN USING THE SAME ROUTE.

KWANDENGEZI TO NEW GERMANY AND RETURN: FROM KWANDENGEZI TAXI RANK IN TOM-TOM ROAD, RIGHT INTO AND ALONG OLD RICHMOND ROAD, TURN LEFT INTO THE M1, PROCEED INTO AND ALONG RICHMOND ROAD, INTO AND ALONG OLD MAIN ROAD, INTO CROMPTON STREET, INTO SHEPSTONE ROAD (M32), INTO ESTON ROAD AND PROCEED TO ANDERSON STREET TAXI RANK ALONG CROMPTON STREET, LAUTH ROAD, GLENUGIE ROAD, OLD MAIN ROAD INTO ANDERSON STREET AND RETURN TO KWANDENGEZI TAXI RANK USING THE SAME ROUTE.

## 12.2 KWANDENGEZI TO DURBAN METRO

FROM KWANDENGEZI TAXI RANK IN TOM-TOM ROAD, RIGHT INTO AND ALONG OLD MAIN ROAD, INTO THE M1 WHICH BEBOMCES HIGGINSON HIGHWAY IN AN EASTERLY DIRECTION AND PROCEED INTO GRIMSBY ROAD, INTO SOUTH COAST ROAD, INTO M7, INTO UMBILO ROAD, INTO WARWICK AVENUE, INTO ALICE STREET, LEFT INTO LEOPOLD STREET AND PROCEED TO CANNONGATE TAXI RANK, AND RETURN TO KWANDE-NGEZI TAXI RANK GENERALLY ALONG THE SAME ROOUTE IN THE OPPOSITE DIRECTION.

2.2 FROM KWANDENGEZI TAXI RANK IN TOM-TOM ROAD, RIGHT INTO AND ALONG OLD RICHMOND ROAD (MR518 WHICH BECOMES MR468), TURN LEFT INTO M1, PROCEED INTO AND ALONG RICHMOND ROAD TO THE ON-RAMP TO THE N3, TURN RIGHT ONTO THE N3 AND PROCEED ALONG THE WESTERN FREEWAY (EAST) INTO OLD DUTCH ROAD, INTO ALICE STREET, INTO SOLDIERS' WAY, RIGHT INTO QUEEN STREET, INTO PINE STREET, INTO RUSSEL STREET, LEFT INTO LEOPOLD STREET AND PROCEED TO CANNONGATE TAXI RANK, AND RETURN TO KWANDE-NGEZI TAXI RANK GENERALLY ALONG THE SAME ROUTE IN THE OPPOSITE DIRECTION.



LGKZNG48-2019-MAR

**REGION: ALL** 

1) Application Number: APP0109373

3) Applicant: MM GAMA ID NO. 8807145368080

Association: UPPER HLABISA TAXI OWNERS

ASSOCIATION

5) Existing Licence Holder: NOT APPLICABLE

**ID NO. NOT APPLICABLE** 

2) Gazette Number: LGKZNG48-2019-MAR

4) Applicant Address: P.O. BOX 143 HLABISA 3937

6) Existing Licence Holder Address:

NOT APPLICABLE

7) Type of application: NEW OPERATING LICENCE

Operating Licence Number: LGKZN0603000181

9) Vehicle Type: MINIBUS

**10)** 1 X 21 (SEATED) + 0 (STANDING)

11) Region: UMKHANYAKUDE

12.1 HLABISA TAXI RANK TO MTUBATUBA

FROM HLABISA TAXI RANK TURN RIGHT TO R618 PROCEED TO MTUBATUBA AND TURN RIGHT ON TO JOHN ROSS HIGH WAY TO THE TAXI AT MTUBATUBA, LOAD RETURN.

8)

12.2 HLABISA TO EMPANGENI

FROM HLABISA TO EMPANGENI TURN RIGHT ON TO R168. PROCEED STRAIGHT TO THE CROSS ROAD AT NKODIBE, TURN RIGHT ON TO N2, PROCEED STRAIGHT, TURN RIGHT ON TO D249 TO ENSELENI DROP THE PASSENGERS THEN PROCEED WITH P517 AND TURN RIGHT ON TO N2, PROCEED AND TURN RIGHT ON TO R102, PROCEED TURN TO TURNER-ROAD AND PROCEED TO B / RANK AT EMPANGENI LOAD AND RETURN.

12.3 | HLABISA TO DURBAN

3.1 FROM HLABISA TO DURBAN, TURN ON TO R618, PROCEED TO NKOBIDE CROSSES, TURN RIGHT ONTO N2 PROCEED STRAIGHT AND TURN LEFT ON TO M4. PROCEED AND TURN RIGHT TO ARGYLE STREET. PROCEED TURN LEFT ON TO UMGENI ROAD, PROCEED AND TURN RIGHT ONTO LEOPOLD STREET AND TURN RIGHT ON TO WARWICK AVENUE, PROCEED AND TURN RIGHT ON TO ALICE STREET, PROCEED STRAIGHT TO JOIN UMGENI ROAD TO A TAXI RANK AT DURBAN STATION, LOAD AND RETURN.

3.2 FROM HLABISA TO DURBAN

FROM HLABISA TO DURBAN TURN RIGHT ON TO R618. PROCEED AND NKOBIDE CROSSES AND TURN RIGHT ON TO N2. PROCEED AND TURN RIGHT TO R102, PROCEED STRAIGHT AND TURN LEFT AT MTHUNZINI FILLING STATION, TURN RIGHT AND JOIN N2 FREEWAY AT MTHUNZINI PLAZA, PROCEED AND TURN LEFT ON TO M4, PROCEED AS MENTIONED ON NO4 TO A TAXI RANK AT DURBAN STATION LOAD AND RETURN.

12.4 | HLABISA TO NONGOMA

FROM HLABISA TO NONGOMA TURN LEFT ON TO P235? 2 PROCEED STRAIGHT TO NONGOMA TAXI RANK LOAD AND RETURN.



LGKZNG48-2019-MAR

**REGION: ALL** 

1) Application Number: APP0109374

3) Applicant: MM GAMA ID NO. 8807145368080

Association: UPPER HLABISA TAXI OWNERS

**ASSOCIATION** 

5) Existing Licence Holder: NOT APPLICABLE

**ID NO. NOT APPLICABLE** 

2) Gazette Number: LGKZNG48-2019-MAR

4) Applicant Address: P.O. BOX 143 HLABISA 3937

6) Existing Licence Holder Address:

**Operating Licence Number:** 

NOT APPLICABLE

7) Type of application: NEW OPERATING LICENCE

9) Vehicle Type: MINIBUS

LGKZN0603000309

10) 1 X 15 (SEATED) + 0 (STANDING)

11) Region: UMKHANYAKUDE

12.1

HLABISA TAXI RANK TO MTUBATUBA

FROM HLABISA TAXI RANK TURN RIGHT TO R618 PROCEED TO MTUBATUBA AND TURN RIGHT ON TO

8)

JOHN ROSS HIGH WAY TO THE TAXI AT MTUBATUBA, LOAD RETURN.

12.2 HLABISA TO EMPANGENI

FROM HLABISA TO EMPANGENI TURN RIGHT ON TO R168. PROCEED STRAIGHT TO THE CROSS ROAD AT NKODIBE, TURN RIGHT ON TO N2, PROCEED STRAIGHT, TURN RIGHT ON TO D249 TO ENSELENI DROP THE PASSENGERS THEN PROCEED WITH P517 AND TURN RIGHT ON TO N2, PROCEED AND TURN RIGHT ON TO R102, PROCEED TURN TO TURNER-ROAD AND PROCEED TO B / RANK AT

EMPANGENI LOAD AND RETURN.

12.3 HLABISA TO DURBAN

3.1 FROM HLABISA TO DURBAN, TURN ON TO R618, PROCEED TO NKOBIDE CROSSES, TURN RIGHT ONTO N2 PROCEED STRAIGHT AND TURN LEFT ON TO M4. PROCEED AND TURN RIGHT TO ARGYLE STREET. PROCEED TURN LEFT ON TO UMGENI ROAD, PROCEED AND TURN RIGHT ONTO LEOPOLD STREET AND TURN RIGHT ON TO WARWICK AVENUE, PROCEED AND TURN RIGHT ON TO ALICE STREET, PROCEED STRAIGHT TO JOIN UMGENI ROAD TO A TAXI RANK AT DURBAN STATION, LOAD

AND RETURN.

3.2 FROM HLABISA TO DURBAN

FROM HLABISA TO DURBAN TURN RIGHT ON TO R618. PROCEED AND NKOBIDE CROSSES AND TURN RIGHT ON TO N2. PROCEED AND TURN RIGHT TO R102, PROCEED STRAIGHT AND TURN LEFT AT MTHUNZINI FILLING STATION, TURN RIGHT AND JOIN N2 FREEWAY AT MTHUNZINI PLAZA, PROCEED AND TURN LEFT ON TO M4, PROCEED AS MENTIONED ON NO4 TO A TAXI RANK AT DURBAN STATION LOAD AND RETURN.

12.4 HLABISA TO NONGOMA

FROM HLABISA TO NONGOMA TURN LEFT ON TO P235? 2 PROCEED STRAIGHT TO NONGOMA TAXI RANK LOAD AND RETURN.



LGKZNG48-2019-MAR

**REGION: ALL** 

1) **Application Number: APP0109384** 

> **Applicant: RT SANGWENI** ID NO. 6105050561084

Association: MONDLO & DISTRICT TAXI OWNERS

ASSOCIATION

3)

2) Gazette Number: LGKZNG48-2019-MAR 4)

**Applicant Address:** P.O BOX 1892 **MONDLO** 

KWAZULU-NATAL

5) Existing Licence Holder: NOT APPLICABLE

**ID NO. NOT APPLICABLE** 

6) **Existing Licence Holder Address:** 

NOT APPLICABLE

7) Type of application: NEW OPERATING LICENCE

**Operating Licence Number:** 8)

LGKZN0803001150

9) Vehicle Type: MINIBUS 10) 1 X 15 (SEATED) + 0 (STANDING)

11) Region: ZULULAND

12.1 MONDLO TO VRYHEID

> STARTING POINT: MONDLO TAXI RANK, TURN RIGHT TO 3RD AVENUE, PROCEED TO P463, PICK UP PASSENGERS ON ALL WARDS, TURN LEFT TO R34, TURN RIGHT TO CRESCENT STREET, PASS MPOFINI SECONDARY SCHOOL, PASS VRYHEID STATION, PROCEED TO CHURCH STREET, DELIVERING PASSENGERS TO MASONS STREET, EAST STREET, HIGH STREET, PRESIDENT STREET, LANDROS STREET, DEPUTASIE STREET, WEST STREET, EMNET STREET, PARK STREET, EDWARD STREET, BACK TO CHURCH STREET AND CROSS UTRECHT STREET. TURN RIGHT TO SHOPRITE TAXI RANK, SECOND ROUTE ENTERING VRYHEID, FROM R34, PASS LAKE SIDE, PROCEEDED TO EAST CROSS SOUTH STREET, UITLANDER, HEREN, AFRIKANER, BOREN, MARKET STREET, UTRECHT TO VRYHEID HOSPITAL AND PRISON, BACK TO EAST STREET, TURN RIGHT TO HLOBANE STREET, SMALL STREET, LANDROS STREET, LEFT TO UTRECHT STREET, RIGHT SHOPRITE TAXI RANK, BACK TO MONDLO ALONG THE SAME ROUTE.

12.2 MONDLO TO MHLONGO FARM

> FROM MONDLO TAXI RANK, PICK UP PASSENGERS, TURN RIGHT TO 3RD AVENUE, LEFT TO GOBINSIMBI STREET, JOIN P258, LEFT D1360, LEFT TO D238, CONTINUE TO MHLONGO FARM TAXI RANK, OFF LOAD AND LOAD PASSENGERS, RETURN TO MONDLO THE SAME ROUTES.

12.3 MONDLO TO MVUNYANE

> FROM MONDLO TAXI RANK, LOAD PASSENGERS, RIGHT TO 3RD AVENUE, TURN LEFT TO GOBINSIMBI STREET, JOIN P258, LEFT TO P199, LEFT TO D1303, TURN RIGHT TO D1309, LEFT A3470 TO MVUNYANE, OFF LOAD AND LOAD PASSENGERS, RETURN TO MONDLO TAXI RANK VIA THE SAME ROUTES.

12.4 MONDLO TO NQUTU

> STARTING POINT: MONDLO TAXI RANK, LEFT TO 3RD AVENUE TO GOBINSIMBI, PROCEED TO P258, PASS KWAMANYATHI BOTTLE STORE, PASS NTABABOMVU, TURN LEFT TO P54, PROCEED TO NQUTU, TURN LEFT TO TAXI RANK, RETURN BACK WITH PASSENGERS THE SAME ROUTE.

12.5 MONDLO TO BLOODRIVER

> FROM MONDLO TAXI RANK, PICK UP PASSENGERS, TURN RIGHT INTO 3RD AVENUE, TURN LEFT INTO GOBINSIMBI STREET, PASS POLICE STATION INTO P258, PASS GRACE, RIGHT P54, LEFT INTO BLOOD RIVER TAXI RANK, OFF LOAD AND PICK UP PASSENGERS, RETURN BACK TO MONDLO TAXI RANK ALONG THE SAME ROUTE



LGKZNG48-2019-MAR

**REGION: ALL** 

1) **Application Number: APP0109399** 

3) **Applicant: CT NGWENYA ID NO.** 7612315748082

Association: MAFUNZE MPUMUZA INADI INCWADI

T.O.A

7)

9)

Existing Licence Holder: MH DUMA

Type of application: NORMAL TRANSFER

**ID NO.** 5901016751087

4) **Applicant Address:** 26 GILBERT ROAD

Gazette Number: LGKZNG48-2019-MAR

**BISLEY PIETERMARITZBURG** 

3201

2)

**Existing Licence Holder Address:** 6)

PO BOX 71623 TAYLORS HALT KWA ZULU NATAL

3200

8) **Operating Licence Number:** 

LGKZN0403001498

10) 1 X 15 (SEATED) + 0 (STANDING)

Vehicle Type: MINIBUS 11) Region: UMGUNGUNDLOVU

DINDI TO PIETERMARITZBURG 12.1

INBOUND: FROM DINDI TERMINUS - D1126 (KPV0068) TO EAST STREET CLINIC RANK - EAST OFF

BOOM (KPC0084).

ROUTE: D1126, MR7, MOSES MABHIDA (EDENDALE), LANGALIBALELE (LONGMARKET), RETIEF,

HOOSEN HAFFEJEE (BERG), MASUKWANA (EAST).

OUTBOUND: FROM EAST STREET CLINIC RANK - EAST OFF BOOM (KPC0084) TO DINDI TERMINUS -

ROUTE: MASUKWANA (EAST), BOON, PINE, MOSES MABHIDA (EDENDALE), MR7, D1126.

ALTERNATIVE ROUTINGS

NONE

RESTRICTION

NONE

SPECIAL CONDITIONS

NONE

DISPUTES AGAINST MAFUNZE, MPUMUZA, INADI, INCWADI TAXI ASSOCIATION

NONE

12.2 **ELANDSKOP TO PIETERMARITZBURG** 

> INBOUND: FROM ELANDSKOP - ZONDI STORE TAXI TERMINUS MR7/ D1123 (KPV0023) TO BERG STREET RANK - BELOW EAST (KPC0028).

> ROUTE: D1122, MR7, MOSES MÀBHIDA (ÉDENDALE), LANGALIBALELE (LONGMARKET), RETIEF, HOOSEN HAFFEJEE (BERG).

OUTBOUND: FROM EAST STREET RANK NO.5 - BELOW EAST (KPC0028) TO ELANDSKOP - ZONDI STORE TAXI TERMINUS MR &/D1122(KPV0023).

ROUTE: HOOSEN HAFFEJEE (BERG), MASUKWANA (EAST), BOOM, PIETERMARITZ, PINE, MOSES MABHIDA (EDENDALE), MR7, D1122.

ALTERNATIVE ROUTINGS.

NONE.

RESTRICTION.

NONE

SPECIAL CONDITIONS

NONE

DISPUTES AGAINST MAFUNZE, MPUMUZA, INADI, INCWADI TAXI ASSOCIATION.



LGKZNG48-2019-MAR

**REGION: ALL** 

12.3 MAGWAGWA TO PIETERMARITZBURG

INBOUND: FROM MAGWAGWA TERMINUS - P390 (KPV0016).

ROUTE: VIA P390, P399, MR7, EDENDALE, LONGMARKET, RETIEF, BERG TO EAST STREET CLINIC RANK – EAST OF BOOM (KPC0084).

OUTBOUND: FROM EAST STREET CLINIC RANK- EAST OFF BOOM (KPC0084)

ROUTE: VIA EAST, BOOM, PINE, KEATE, EDENDALE, MR7, P390, P399 TO MAGWAGWA TERMINUS – P390 (KPV0016).

12.4 TAFULENI TO PIETERMARITZBURG

INBOUND: FROM TAFULENI TERMINUS - D1128 (KPV0062)

ROUTE VIA D1128, MR7, EDENDALE, LONGMARKET, RETIEF, BERG, EAST TO EAST STREET CLINIC RANK – EAST OF BOOM (KPC0084).

OUTBOUND: FROM EAST STREET CLINIC RANK- EAST OFF BOOM (KPC0084)

ROUTE VIA EAST, BOOM, PINE, KEATE, EDENDALE, MR7, D1128 TO TAFULENI TERMINUS – D1128 (KPV0062).

**12.5** 9. DEEPDALE TO PIETERMARITZBURG

INBOUND FROM: DEEPDALE TO BERG STREET RANK NO9.5 - BELOW EAST (KPC0028).

ROUTE: P124, MR7, MOSES MABHIDA (EDENDALE), LANGALIBALELE (LONGMARKET), RETIEF, HOOSEN HAFFEJEE (BERG).

OUTBOUND FROM: BERG STREET RANK NO.5 - BELOW EAST (KPC0028) TO DEEPDALE.

ROUTE: HOOSEN HAFFEJEE (BERG), MASUKWANA (EAST), PIETERMARITZ, PINE, MOSES MABHIDA (EDENDALE), MR7, P124.

ALTERNATIVE ROUTINGS

NONE

RESTRICTION

NONE

SPECIAL CONDITIONS

NONE

DISPUTES AGAINST MAFUNZE, MPUMUZA, INADI, INCWADI TAXI ASSOCIATION

NONE.

12.6 10. NCWADI TO PIETERMARITZBURG

INBOUND FROM: NCWADI TO BERG STREET RANK NO.5 - BELOW EAST (KPC0028).

ROUTE: P121, MR7, MOSES MABHIDA (EDENDALE), LANGALIBALELE (LONGMARKET), RETIEF, HOOSEN HAFFEJEE (BERG).

OUTBOUND FROM: BERG STREET RANK NO.5 - BELOW EAST (KPC0028) TO NCWADI.

ROUTE: HOOSEN HAFFEJEE (BERG), MASUKWANA (EAST), PIETERMARITZ, PINE, MOSES MABHIDA (EDENDALE), MR7, P121.

DISPUTES AGAINST MAFUNZE, MPUMUZA, INADI, INCWADI TAXI ASSOCIATION NONE



LGKZNG48-2019-MAR

**REGION: ALL** 

## 12.7 11. QANDA TO PIETERMARITZBURG

INBOUND FROM: QANDA TERMINUS – D1127 (KPV0065) TO EAST STREET CLINIC RANK – EAST OFF BOOM (KPC0084).

ROUTE: D1127, MR7, MOSES MABHIDA (EDENDALE), LANGALIBALELE (LONGMARKET), RETIEF, HOOSEN HAFFEJEE (BERG), MASUKWANA (EAST).

OUTBOUND FROM: EAST STREET CLINIC RANK – EAST OFF BOOM (KPC0084) TO QANDA TERMINUS – D1127 (KPV0065).

ROUTE: MASUKWANA (EAST), BOOM, PINE, MOSES MABHIDA (EDENDALE) MR7, D1127.

ALTERNATIVE ROUTINGS

NONE

RESTRICTION

NONE

SPECIAL CONDITIONS

NONE

DISPUTES AGAINST MAFUNZE, MPUMUZA, INADI, INCWADI TAXI ASSOCIATION

NONE

#### 12.8 1. MAFUNZE TO PIETERMARITZBURG

INBOUND.

FROM: MAFUNZE ROUTE VIA D1123, D1124, MR 7, EDENDALE, LONGMARKET, RETIEF, BERG TO BERG STREET RANK NO. 5 – BELOW EAST (KPC0028).

OUTROUND

FROM BERG STREET RANK NO. 5 - BELOW EAST (KPC0028)"

ROUTE VIA BERG, EAST, PIETERMARITZ, PINE, KÉATE, EDÉNDALE, MR 7, D1124, D1123 TO MAFUNZE – D1123(KPV0036).

## 12.9 2. GIBSON GATE TO PITERMARITZBURG

INBOUND FROM: GIBSON GATE TERMINUS – SEVONTEIN PRISON (KPV0032).
ROUTE: VIA UNNAMED ROAD, D1124, MR7, EDENDALE, LONGMARKET, RETIEF, BERG
TO BERG STREET RANK NO.5 – BELOW EAST (KPC0028).

OUTBOUND FROM: BERG STREET RANK, NO. 5 BELOW EAST (KPC0028).

ROUTE VIA BERG, EAST, PIETERMARITZ, PINE, KEATE, EDENDALE, MR 7, D1124, UNNAMED ROAD TO GIBSON GATE TERMINUS – SEVONTEIN PRISON (KPV0032).

## 12.10 3. ZONDI STORE TO PIETERMARITZBURG.

INBOUND FROM: MAFAKATHINI - ZONDI STORE - D1122/P 402 (KPV0012).

ROUTE VIA D1122, MR7, EDENDALE, LONGMARKET, RETIEF, BÈRG TO BÉRG STREET RANK NO.5 – BELOW EAST (KPC0028).

OUTBOUND FROM:BERG STREET RANK NO.5 BELOW EAST (KPC0028).

ROUTE VIA BERG, EAST, PIETERMARITZ, PINE, KEATE, EDENDALE, MR7, D112 TO MAFAKATHINI – ZONDI STORE – D1122/P402 (KPV0012).

## 12.11 4. MASWAZINI TO PIETERMARITZBURG

INBOUND FROM: MASWAZINI TERMINUS - D1139 (KPV0084).

ROUTE VIA D1139, P402, MR7, EDENDALE, LONGMARKET, RETIEF, BERG TO BERG STREET RANK NO.5 – BELOW EAST (KPC0028).

OUTBOUND FROM: BERG STREET RANK NO.5 BELOW EAST (KPC0028)

"ROUTE VIA BERG, EAST, PIETERMARITZ, PINE, KEATE, EDÈNDALE, MR7, D1139 TO MASWAZINI TERMINUS – D1139 (KPV0084).



LGKZNG48-2019-MAR

**REGION: ALL** 

1) Application Number: APP0109407

3) Applicant: SK NZAMA ID NO. 7912045587085

**Association: PMBURG LONG DISTANCE TAXI** 

ASSOCIATION

5) Existing Licence Holder: A NZAMA

**ID NO.** 3107135106086

2) Gazette Number: LGKZNG48-2019-MAR

4) Applicant Address: P O BOX 196

EDENDALE

**PIETERMARITZBURG** 

3217

6) Existing Licence Holder Address:

BENONI BENONI KWA-ZULU

KWA-ZULU NATAL

1500

7) Type of application: DECEASED TRANSFER 8) Operating Licence Number: LKNKZN017414

9) Vehicle Type: NOT AVAILABLE 10) 1 X 15 (SEATED) + 0 (STANDING)

11) Region: UMGUNGUNDLOVU

## 12.1 PIETERMARITZBURG TO DURBAN

FROM CHURCH ST RANK NO. 3 INTO OLD MARKET ST, INTO HENRIETTA ST, RIGHT INTO JABU NDLOVU ST, LEFT INTO CHIEF ALBERT LUTHULI ST, INTO ALAN PATON ST ONTO N3, INTO OLD DUTCH RD, TO ALICE ST RANK DBN.

ALTERNATIVE OUTBOUND ROUTE: FROM CHURCH ST RANK NO. 3 INTO OLD MARKET ST, INTO HENRIETTA ST, RIGHT INTO JABU NDLOVU ST, LEFT INTO CHIEF ALBERT LUTHULI ST, INTO ALAN PATON ST ONTO N3, ONTO M13, INTO OLD MAIN RD PINETOWN, DROP OFF PASSENGERS AT APPROVED RANK ON OLD MAIN RD IN PINETOWN, NO PICKING UP, FOLLOW OLD MAIN RD ONTO N3, INTO OLD DUTCH RD INTO ALICE STREET RANK DURBAN.

INBOUND ROUTE: FROM ALICE STREET RANK DURBAN DIRECTLY ONTO N3 TAKE OFF RAMP AT BHAMBATHA RD (OLD GREYTOWN RD), INTO CHURCH ST, RIGHT INTO EAST ST, LEFT INTO PIETERMARITZ ST LEFT INTO BOSHOFF ST RIGHT INTO CHURCH ST, RIGHT INTO OTTO ST, LEFT INTO PIETERMARITZ ST, LEFT INTO PINE ST, LEFT INTO CHURCH ST, RIGHT INTO WEST ST, LEFT INTO LANGALIBALELE ST, INTO OLD MARKET TO CHURCH ST RANK NO 3.

12.2 | PIETERMARITZBURG - EMPANGENI (ASSOCIATION RESTRICTION: MAXIMUM 6 VEHICLES PER DAY)

OUTBOUND ROUTE: FROM CHURCH ST RANK NO. 3 INTO OLD MARKET ST, INTO HENRIETTA ST, RIGHT INTO JABU NDLOVU ST, LEFT INTO CHIEF ALBERT LUTHULI ST, INTO ALAN PATON ST ONTO N3, ONTO N2 TAKE OFF RAMP AT MAIN RD (R34) EMPANGENI TO APPROVED TAXI RANK AT EMPANGENI.

INBOUND ROUTE: FROM APPROVED TAXI RANK AT EMPANGENI DIRECTLY ONTO MAIN RD (R34) ONTO N2 ONTO N3 TAKE OFF RAMP AT BHAMBATHA RD (OLD GREYTOWN RD), INTO CHURCH ST, RIGHT INTO EAST ST, LEFT INTO PIETERMARITZ ST LEFT INTO BOSHOFF ST RIGHT INTO CHURCH ST, RIGHT INTO OTTO ST, LEFT INTO PIETERMARITZ ST, LEFT INTO PINE ST LEFT INTO CHURCH ST, RIGHT INTO WEST ST, LEFT INTO LANGALIBALELE ST, INTO OLD MARKET TO CHURCH ST RANK NO 3.

12.3 PIETERMARITZBURG - HAMMERSDALE (ASSOCIATION LIMIT: MAXIMUM 15 VEHICLES PER DAY)

## **OUTBOUND ROUTE:**

FROM CHURCH ST RANK NO. 3 INTO OLD MARKET ST, INTO HENRIETTA ST, RIGHT INTO JABU NDLOVU ST, LEFT INTO CHIEF ALBERT LUTHULI ST, INTO ALAN PATON ST ONTO N3, TAKE OFF RAMP AT CATO RIDGE RIGHT ONTO P385 TO APPROVED TAXI RANK AT HAMMERSDALE.

INBOUND ROUTE: FROM APPROVED TAXI RANK AT HAMMERSDALE DIRECTLY ONTO P 385 ONTO N3 TAKE OFF RAMP AT BHAMBATHA RD (OLD GREYTOWN RD), INTO CHURCH ST, RIGHT INTO EAST ST, LEFT INTO PIETERMARITZ ST LEFT INTO BOSHOFF ST RIGHT INTO CHURCH ST, RIGHT INTO OTTO ST, LEFT INTO PIETERMARITZ ST, LEFT INTO PINE ST, LEFT INTO CHURCH ST, RIGHT INTO WEST ST, LEFT INTO LANGALIBALELE ST, INTO OLD MARKET TO CHURCH ST RANK NO 3.



LGKZNG48-2019-MAR

**REGION: ALL** 

12.4 PIETERMARITZBURG - PORT SHEPSTONE (ASSOCIATION LIMIT: MAXIMUM 8 VEHICLES PER DAY)

#### OUTBOUND ROUTE:

FROM CHURCH ST RANK NO. 3 INTO OLD MARKET ST, INTO HENRIETTA ST, RIGHT INTO JABU NDLOVU ST, LEFT INTO CHIEF ALBERT LUTHULI ST, INTO ALAN PATON ST ONTO N3, ONTO N2 SOUTH BOUND, TAKE OFF RAMP AT ORIBI TOLL PLAZA ONTO MAIN RD TO APPROVED TAXI RANK IN PORT SHEPSTONE, NO PICK UP AND RETURN TO PIETERMARITZBURG EMPTY.

INBOUND ROUTE: FROM APPROVED TAXI RANK IN PORT SHEPSTONE NO PICK UP ONTO MAIN RD TO N2 NORTH BOUND AT ORIBI TOLL PLAZA, ONTO N3, TAKE OFF RAMP AT BHAMBATHA RD (OLD GREYTOWN RD), INTO CHURCH ST, RIGHT INTO EAST ST, LEFT INTO PIETERMARITZ ST LEFT INTO BOSHOFF ST RIGHT INTO CHURCH ST, RIGHT INTO OTTO ST, LEFT INTO PIETERMARITZ ST, LEFT INTO PINE ST, LEFT INTO CHURCH ST, RIGHT INTO WEST ST, LEFT INTO LANGALIBALELE ST, INTO OLD MARKET TO CHURCH ST RANK NO 3.

12.5 | PIETERMARITZBURG - ISIPINGO (ASSOCIATION LIMIT: MAXIMUM 10 VEHICLE PER DAY)

#### OUTBOUND ROUTE:

FROM CHURCH ST RANK NO. 3 INTO OLD MARKET ST, INTO HENRIETTA ST, RIGHT INTO JABU NDLOVU ST, LEFT INTO CHIEF ALBERT LUTHULI ST, INTO ALAN PATON ST ONTO N3, ONTO N2 SOUTH BOUND, TAKE OFF AMP AT R102 PROSPECTON RD, TO APPROVED TAXI RANK AT ISIPINGO. INBOUND ROUTE: FROM APPROVED TAXI RANK AT ISIPINGO ONTO PROSPECTON ROAD ONTO N2 NORTH BOUND, ONTO N3, TAKE OFF RAMP AT BHAMBATHA RD (OLD GREYTOWN RD), INTO CHURCH ST, RIGHT INTO EAST ST, LEFT INTO PIETERMARITZ ST INTO LEFT INTO BOSHOFF ST RIGHT INTO CHURCH ST, RIGHT INTO OTTO ST, LEFT INTO PIETERMARITZ ST, LEFT INTO PINE ST, LEFT INTO CHURCH ST, RIGHT INTO WEST ST, LEFT INTO LANGALIBALELE ST, INTO OLD MARKET TO CHURCH ST RANK NO 3.

12.6 | PIETERMARITZBURG - KOKSTAD (ASSOCIATION LIMIT: MAXIMUM 15 VEHICLES PER DAY)

OUTBOUND ROUTE: FROM CHURCH ST RANK NO. 3 INTO OLD MARKET ST, INTO HENRIETTA ST, RIGHT INTO JABU NDLOVU ST, LEFT INTO CHIEF ALBERT LUTHULI ST, INTO ALAN PATON ST, LEFT INTO ALEXANDRA RD, ONTO RICHMOND RD ONTO R56, N2 SOUTH BOUND, TO APPROVED TAXI RANK IN KOKSTAD.

INBOUND ROUTE: FROM APPROVED TAXI RANK IN KOKSTAD ONTO N2 NORTH BOUND, ONTO R 56 ONTO RICHMOND RD, INTO ALEXANDRA RD, LEFT INTO CAMPS DRIFT RD, RIGHT ONTO EDENDALE RD, RIGHT INTO CHURCH ST, RIGHT INTO WEST ST, LEFT INTO LANGALIBALELE ST, LEFT INTO RETIEF ST, LEFT INTO CHURCH ST TO CHURCH ST RANK NO 3.

12.7 | PIETERMARITZBURG - UMZIMKHULU (ASSOCIATION LIMIT: MAXIMUM 8 VEHICLES PER DAY)

## OUTBOUND ROUTE:

FROM CHURCH ST RANK NO. 3 INTO OLD MARKET ST, INTO HENRIETTA ST, RIGHT INTO JABU NDLOVU ST, LEFT INTO CHIEF ALBERT LUTHULI ST, INTO ALAN PATON ST, LEFT INTO ALEXANDRA RD, ONTO RICHMOND RD ONTO R56, TO APPROVED TAXI RANK AT UMZIMKHULU.

INBOUND ROUTE: FROM APPROVED TAXI RANK AT UMZIMKHULU ONTO R 56 ONTO RICHMOND RD, INTO ALEXANDRA RD, LEFT INTO CAMPS DRIFT RD, RIGHT ONTO EDENDALE RD, RIGHT INTO CHURCH ST, RIGHT INTO WEST ST, LEFT INTO LANGALIBALELE ST, LEFT INTO RETIEF ST LEFT INTO CHURCH ST TO CHURCH ST RANK NO 3.

12.8 PIETERMARITZBURG - IXOPO (ASSOCIATION LIMIT: MAXIMUM 20 VEHICLES PER DAY)

## OUTBOUND ROUTE.

FROM CHURCH ST RANK NO. 3 INTO OLD MARKET ST, INTO HENRIETTA ST, RIGHT INTO JABU NDLOVU ST, LEFT INTO CHIEF ALBERT LUTHULI ST, INTO ALAN PATON ST, LEFT INTO ALEXANDRA RD, ONTO RICHMOND RD ONTO R56, TO APPROVED TAXI RANK AT IXOPO.

INBOUND ROUTE: FROM APPROVED TAXI RANK AT IXOPO ONTO R 56 ONTO RICHMOND RD, INTO ALEXANDRA RD, LEFT INTO CAMPS DRIFT RD, RIGHT ONTO EDENDALE RD, RIGHT INTO CHURCH ST, RIGHT INTO WEST ST, LEFT INTO LANGALIBALELE ST, LEFT INTO RETIEF ST LEFT INTO CHURCH ST TO CHURCH ST RANK NO 3.



LGKZNG48-2019-MAR

**REGION: ALL** 

12.9 PIETERMARITZBURG - RICHMOND (ASSOCIATION LIMIT: MAXIMUM 18 VEHICLES PER DAY)

## **OUTBOUND ROUTE:**

FROM CHURCH ST RANK NO. 3 INTO OLD MARKET ST, INTO HENRIETTA ST, RIGHT INTO JABU NDLOVU ST, LEFT INTO CHIEF ALBERT LUTHULI ST, INTO ALAN PATON ST, LEFT INTO ALEXANDRA RD, ONTO RICHMOND RD ONTO R56, TO APPROVED TAXI RANK AT RICHMOND.

INBOUND ROUTE: FROM APPROVED TAXI RANK AT RICHMOND ONTO R 56 ONTO RICHMOND RD, INTO ALEXANDRA RD, LEFT INTO CAMPS DRIFT RD, RIGHT ONTO EDENDALE RD, RIGHT INTO CHURCH ST, RIGHT INTO WEST ST, LEFT INTO LANGALIBALELE ST, LEFT INTO RETIEF ST LEFT INTO CHURCH ST TO CHURCH ST RANK NO 3.

PIETERMARITZBURG - NEWCASTLE (ASSOCIATION LIMIT: 15 VEHICLES PER DAY)

OUTBOUND ROUTE: FROM CHURCH ST RANK NO 1. ONTO CHURCH ST, RIGHT INTO WEST ST, RIGHT INTO VICTORIA RD, LEFT INTO CHATTERTON RD, INTO TOWN BUSH RD ONTO N3 NORTH BOUND ONTO N11 TO APPROVED TAXI RANK AT NEWCASTLE.

INBOUND ROUTE: FROM APPROVED TAXI RANK AT NEWCASTLE ONTO N11, ONTO N3 SOUTH BOUND INTO OFF RAMP AT BHAMBATHA RD (GREYTOWN RD), INTO CHURCH ST, RIGHT INTO OTTO ST, LEFT INTO PIETERMARITZ ST, INTO PINE ST TO CHURCH ST RANK NO 1.

12.11 | PIETERMARITZBURG - LADYSMITH (ASSOCIATION LIMIT: 15 VEHICLES PER DAY)

OUTBOUND ROUTE: FROM CHURCH ST RANK NO 1. ONTO CHURCH ST, RIGHT INTO WEST ST, RIGHT INTO VICTORIA RD, LEFT INTO CHATTERTON RD, INTO TOWN BUSH RD ONTO N3 NORTH BOUND ONTO N11 TO APPROVED TAXI RANK AT LADYSMITH.

INBOUND ROUTE: FROM APPROVED TAXI RANK AT LADYSMITH ONTO N11 ONTO N3 SOUTH BOUND, ONTO OFF RAMP AT BHAMBATHA RD (GREYTOWN RD), INTO CHURCH ST, RIGHT INTO OTTO ST, LEFT INTO PIETERMARITZ ST, INTO PINE ST TO CHURCH ST RANK NO 1.

12.12 | PIETERMARITZBURG - ESTCOURT (ASSOCIATION LIMIT: 11 VEHICLES PER DAY)

OUTBOUND ROUTE: FROM CHURCH ST RANK NO 1. ONTO CHURCH ST, RIGHT INTO WEST ST, RIGHT INTO VICTORIA RD, LEFT INTO CHATTERTON RD, INTO TOWN BUSH RD ONTO N3 NORTH BOUND, OFF RAMP AT ESTCOURT SOUTH, ONTO R103 TO APPROVED TAXI RANK AT ESTCOURT.

INBOUND ROUTE: FROM APPROVED TAXI RANK AT ESTCOURT ONTO R 103 ONTO N3 SOUTH BOUND AT ESCOURT SOUTH ON RAMP, ONTO OFF RAMP AT BHAMBATHA RD (GREYTOWN RD), INTO CHURCH ST, RIGHT INTO OTTO ST, LEFT INTO PIETERMARITZ ST, INTO PINE ST TO CHURCH ST RANK NO 1.

12.13 PIETERMARITZBURG - BERGVILLE (ASSOCIATION LIMIT: MAXIMUM 6 VEHICLES PER DAY)

OUTBOUND ROUTE: FROM CHURCH ST RANK NO 1. ONTO CHURCH ST, RIGHT INTO WEST ST, RIGHT INTO VICTORIA RD, LEFT INTO CHATTERTON RD, INTO TOWN BUSH RD ONTO N3 NORTH BOUND, ONTO R74 TO APPROVED TAXI RANK AT BERGVILLE, NO PICK UP AND RETURN TO PIETERMARITZBURG EMPTY.

INBOUND ROUTE: FROM APPROVED TAXI RANK AT BERGVILLE NO PICK UP ONTO R74 ONTO N3 SOUTH BOUND ONTO OFF RAMP AT BHAMBATHA RD (GREYTOWN RD), INTO CHURCH ST, RIGHT INTO OTTO ST, LEFT INTO PIETERMARITZ ST, INTO PINE ST TO CHURCH ST RANK NO 1.

**12.14** PIETERMARITZBURG - UNDERBERG VIA BULWER (ASSOCIATION LIMIT: MAXIMUM 12 VEHICLES PER DAY)

OUTBOUND ROUTE: FROM CHURCH ST TERMINAL NO 1 ONTO CHURCH ST, LEFT ONTO KEAT ST, INTO EDENDALE RD INTO MR 7, LEFT INTO R 617 DROP OFF AT APPROVED TAXI RANK IN BULWER CONTINUE ON R617 TO APPROVED TAXI RANK IN UNDERBURG.

INBOUND ROUTE: FROM APPROVED TAXI RANK IN UNDERBURG ONTO R 617 TO APPROVED TAXI RANK AT BULWER. NO DROP OFF, ONLY PICK UP AT BULWER TAXI RANK, PROCEED ALONG R 617, LEFT INTO MR7 INTO EDENDALE RD, RIGHT INTO CHURCH ST, LEFT INTO EAST ST, LEFT INTO PIETERMARITZ ST, LEFT INTO PINE ST TO CHURCH ST TERMINAL NO 1.

12.20

CHARTER SERVICE



## GAZETTE

LGKZNG48-2019-MAR

**REGION: ALL** 12.15 PIETERMARITZBURG - MATATIELE (ASSOCIATION LIMIT: MAXIMUM 20 VEHICLES PER DAY) FROM CHURCH ST RANK NO. 2 ONTO CHURCH ST, LEFT INTO KEAT ST, INTO EDENDALE RD, LEFT INTO CAMPS DRIFT RD, RIGHT INTO ALEXANDRA RD, INTO RICHMOND RD, INTO R 56 INTO N2 BACK ONTO R 56 TO APPROVED TAXI RANK AT MATATIELE. INBOUND ROUTE: FROM APPROVED TAXI RANK AT MATATIELE ONTO R 56 ONTO N2 ONTOR 56 INTO RICHMOND RD, INTO ALEXANDRA RD, LEFT INTO CAMPS DRIFT RD, RIGHT INTO EDENDALE RD, RIGHT INTO CHURCH ST, RIGHT INTO WEST ST, LEFT INTO LANGILEBALELE LEFT INTO OLD MARKET LEFT INTO CHURCH ST, RIGHT INTO OTTO ST, LEFT INTO PIETERMARITZ ST, LEFT INTO PINE ST, TO CHURCH ST RANK NO 2. PIETERMARITZBURG - GREYTOWN (ASSOCIATION LIMIT: 25 VEHICLES PER DAY) 12.16 OUTBOUND ROUTE: FROM DORPSPRUIT TAXI TERMINAL ONTO BHAMBATHA RD ONTO R33 TO APPROVED TAXI RANK IN GREYTOWN. INBOUND ROUTE: FROM APPROVED TAXI RANK IN GREYTOWN ONTO R33 ONTO BHAMBATHA RD INTO CHURCH ST, LEFT INTO WEST ST LEFT INTO LANGALIBALELE ST LEFT INTO EAST ST, RIGHT INTO CHURCH ST, INTO BHAMBATHA RD TO DORPSPRUIT TAXI TERMINAL. 12.17 PIETERMARITZBURG - KRANSKOP (ASSOCIATION LIMIT: MAXIMUM 10 VEHICLES PER DAY) OUTBOUND ROUTE: FROM DORPSPRUIT TAXI TERMINAL ONTO BHAMBATHA RD ONTO R33 ONTO R74 TO APPROVED TAXI RANK IN KRANSKOP. INBOUND ROUTE: FROM APPROVED TAXI RANK IN KRANSKOP ONTO R74 ONTO R33 ONTO BHAMBATHA RD INTO CHURCH ST, LEFT INTO WEST ST LEFT INTO LANGALIBALELE ST LEFT INTO EAST ST, RIGHT INTO CHURCH ST, INTO BHAMBATHA RD TO DORPSPRUIT TAXI TERMINAL 12.18 PIETERMARITZBURG - NEW HANOVER (ASSOCIATION LIMIT: MAXIMUM 10 VEHICLES PER DAY) OUTBOUND ROUTE: FROM DORPSPRUIT TAXI TERMINAL ONTO BHAMBATHA RD ONTO R33 TO APPROVED TAXI RANK AT NEW HANOVER, NO PICK UP OF PASSENGERS AND RETURN TO PIETERMARITZBURG EMPTY. INBOUND ROUTE: FROM APPROVED TAXI RANK IN NEW HANOVER NO PICK UP PASSENGERS ONTO R33 ONTO BHAMBATHA RD INTO CHURCH ST, LEFT INTO WEST ST LEFT INTO LANGALIBALELE ST LEFT INTO EAST ST, RIGHT INTO CHURCH ST, INTO BHAMBATHA RD TO DORPSPRUIT TAXI TERMINAL. PIETERMARITZBURG - MOOI RIVER (ASSOCIATION LIMIT: MAXIMUM 10 VEHICLES PER DAY) 12.19 OUTBOUND ROUTE: FROM DORPSRUIT TAXI TERMINAL ONTO BHAMBATHA RD ONTO N3 NORTHBOUND TO APPROVED TAXI RANK AT MOOI RIVER. INBOUND ROUTE: FROM APPROVED TAXI RANK AT MOOI RIVER ONTO N3 SOUTHBOUND TO BHAMBATHA RD INTO CHURCH ST, RIGHT INTO OTTO ST, LEFT INTO PIETERMARITZ ST, LEFT INTO PINE ST, LEFT INTO CHURCH ST, RIGHT INTO WEST ST, LEFT INTO LANGALIBALELE ST LEFT INTO EAST ST, RIGHT INTO CHURCH ST TO DORPSPRUIT TAXI TERMINAL.

FROM APPROVED TAXI RANK IN PIETERMARITZBURG TO POINTS WITHIN THE PROVINCE OF KWAZULU-NATAL ONLY. NO PICKING UP OR SETTING DOWN OF PASSENGERS EN ROUTE.



LGKZNG48-2019-MAR

**REGION: ALL** 

12.21 | APPLICABLE TO ALL ROUTES - NO DROPPING OFF EN ROUTE UNLESS SCONDITIONS/RESTRICTIONS

PASSENGERS MAY BE PICKED UP AND/OR SET DOWN ONLY AT DESIGNATED TAXI RANK OR TAXI STOP, WHICH SHALL EXCLUDE BUS STOPS.

ENTRY OR RANKING ON PRIVATE PROPERTY IS NOT PERMITTED WITHOUT PERMISSION OF THE LANDLORD, A COPY OF WHICH MUST BE SUPPLIED TO THE BOARD BEFORE ISSUE OPERATING LICENSE.

WITHOUT HAVING ENTERED INTO AN AGREEMENT WITH OTHER OPERATORS ON A COMMON ROUTE, AS CONTEMPLATED BY SECTION 88 (2) (B) OF ACT 22 OF 2000, THE PICKING UP OR SETTING DOWN OF PASSENGERS ON SUCH ROUTE IS NOT PERMITTED. A COPY OF SUCH AGREEMENT MUST BE SUPPLIED TO THE BOARD.

AT RANKS, WHETHER ON -STREET OR OFF-STREET, ONLY THE TAXIS THAT CAN BE ACCOMMODATED IN THE DEMARCATED AREA MAY OCCUPY THE RANK, EXCESS VEHICLES MUST HOLD ELSEWHERE AT DESIGNATED HOLDING AREAS.

RANK PERMITS OR LETTERS OF AUTHORITY MUST BE PRODUCED IN RESPECT OF ALL RANKS IN MUNICIPAL ARREARS, IN PARTICULAR MAJOR TOWNS AND CITIES.

THE ALLOCATION OF ANY ROUTE OR PORTION OF A ROUTE IS SUBJECT TO THE CONDITION THAT IT HAS BEEN APPROVED AND ALLOCATED IN GOOD FAITH AND THAT SUCH ROUTE WILL BE INVALID SHOULD IT TRANSPIRE THAT THE ROUTE OR PORTION THEREOF WILL, OR HAS CAUSED CONFLICT DUE TO IT HAVING BEEN APPROVED BASED ON INCORRECT OR FALSE INFORMATION SUPPLIED TO THE BOARD OR AS A RESULT OF AN ERROR. IN SUCH INSTANCE THE OPERATING LICENSE MUST BE RETURNED TO THE BOARD FOR CORRECTION.

THE VEHICLE MUST BE COVERED BY MOTOR VEHICLE INSURANCE AS WELL AS PERSONAL LIABILITY INSURANCE.

PECIFIED.



LGKZNG48-2019-MAR

**REGION: ALL** 

1) **Application Number: APP0109408** 

3) **Applicant: SK NZAMA** ID NO. 7912045587085

Association: PMBURG LONG DISTANCE TAXI

ASSOCIATION

**Existing Licence Holder:** A NZAMA

**ID NO.** 3107135106086

2) Gazette Number: LGKZNG48-2019-MAR

4) **Applicant Address:** P O BOX 196 **EDENDALE** 

**PIETERMARITZBURG** 

**Existing Licence Holder Address:** 6)

> BENONI **BENONI BENONI** KWA-ZULU NATAL 1500

Type of application: DECEASED TRANSFER 8) **Operating Licence Number: LKNKZN017415** 7)

9) Vehicle Type: NOT AVAILABLE 10) 1 X 15 (SEATED) + 0 (STANDING)

11) Region: UMGUNGUNDLOVU

#### 12.1 PIETERMARITZBURG TO DURBAN

FROM CHURCH ST RANK NO. 3 INTO OLD MARKET ST, INTO HENRIETTA ST, RIGHT INTO JABU NDLOVU ST, LEFT INTO CHIEF ALBERT LUTHULI ST, INTO ALAN PATON ST ONTO N3, INTO OLD DUTCH RD, TO ALICE ST RANK DBN.

ALTERNATIVE OUTBOUND ROUTE: FROM CHURCH ST RANK NO. 3 INTO OLD MARKET ST, INTO HENRIETTA ST. RIGHT INTO JABU NDLOVU ST. LEFT INTO CHIEF ALBERT LUTHULI ST. INTO ALAN PATON ST ONTO N3, ONTO M13, INTO OLD MAIN RD PINETOWN, DROP OFF PASSENGERS AT APPROVED RANK ON OLD MAIN RD IN PINETOWN, NO PICKING UP, FOLLOW OLD MAIN RD ONTO N3, INTO OLD DUTCH RD INTO ALICE STREET RANK DURBAN.

INBOUND ROUTE: FROM ALICE STREET RANK DURBAN DIRECTLY ONTO N3 TAKE OFF RAMP AT BHAMBATHA RD (OLD GREYTOWN RD), INTO CHURCH ST, RIGHT INTO EAST ST, LEFT INTO PIETERMARITZ ST LEFT INTO BOSHOFF ST RIGHT INTO CHURCH ST, RIGHT INTO OTTO ST, LEFT INTO PIETERMARITZ ST, LEFT INTO PINE ST, LEFT INTO CHURCH ST, RIGHT INTO WEST ST, LEFT INTO LANGALIBALELE ST, INTO OLD MARKET TO CHURCH ST RANK NO 3.

12.2 PIETERMARITZBURG - EMPANGENI (ASSOCIATION RESTRICTION: MAXIMUM 6 VEHICLES PER DAY)

OUTBOUND ROUTE: FROM CHURCH ST RANK NO. 3 INTO OLD MARKET ST, INTO HENRIETTA ST, RIGHT INTO JABU NDLOVU ST, LEFT INTO CHIEF ALBERT LUTHULI ST, INTO ALAN PATON ST ONTO N3, ONTO N2 TAKE OFF RAMP AT MAIN RD (R34) EMPANGENI TO APPROVED TAXI RANK AT EMPANGENI.

INBOUND ROUTE: FROM APPROVED TAXI RANK AT EMPANGENI DIRECTLY ONTO MAIN RD (R34) ONTO N2 ONTO N3 TAKE OFF RAMP AT BHAMBATHA RD (OLD GREYTOWN RD), INTO CHURCH ST, RIGHT INTO EAST ST, LEFT INTO PIETERMARITZ ST LEFT INTO BOSHOFF ST RIGHT INTO CHURCH ST, RIGHT INTO OTTO ST, LEFT INTO PIETERMARITZ ST, LEFT INTO PINE ST LEFT INTO CHURCH ST, RIGHT INTO WEST ST, LEFT INTO LANGALIBALELE ST, INTO OLD MARKET TO CHURCH ST RANK NO 3.

12.3 PIETERMARITZBURG - HAMMERSDALE (ASSOCIATION LIMIT: MAXIMUM 15 VEHICLES PER DAY)

## OUTBOUND ROUTE:

FROM CHURCH ST RANK NO. 3 INTO OLD MARKET ST, INTO HENRIETTA ST, RIGHT INTO JABU NDLOVU ST, LEFT INTO CHIEF ALBERT LUTHULI ST, INTO ALAN PATON ST ONTO N3, TAKE OFF RAMP AT CATO RIDGE RIGHT ONTO P385 TO APPROVED TAXI RANK AT HAMMERSDALE.

INBOUND ROUTE: FROM APPROVED TAXI RANK AT HAMMERSDALE DIRECTLY ONTO P 385 ONTO N3 TAKE OFF RAMP AT BHAMBATHA RD (OLD GREYTOWN RD), INTO CHURCH ST, RIGHT INTO EAST ST, LEFT INTO PIETERMARITZ ST LEFT INTO BOSHOFF ST RIGHT INTO CHURCH ST, RIGHT INTO OTTO ST, LEFT INTO PIETERMARITZ ST, LEFT INTO PINE ST, LEFT INTO CHURCH ST, RIGHT INTO WEST ST, LEFT INTO LANGALIBALELE ST, INTO OLD MARKET TO CHURCH ST RANK NO 3.



LGKZNG48-2019-MAR

**REGION: ALL** 

12.4 PIETERMARITZBURG - PORT SHEPSTONE (ASSOCIATION LIMIT: MAXIMUM 8 VEHICLES PER DAY)

#### OUTBOUND ROUTE:

FROM CHURCH ST RANK NO. 3 INTO OLD MARKET ST, INTO HENRIETTA ST, RIGHT INTO JABU NDLOVU ST, LEFT INTO CHIEF ALBERT LUTHULI ST, INTO ALAN PATON ST ONTO N3, ONTO N2 SOUTH BOUND, TAKE OFF RAMP AT ORIBI TOLL PLAZA ONTO MAIN RD TO APPROVED TAXI RANK IN PORT SHEPSTONE, NO PICK UP AND RETURN TO PIETERMARITZBURG EMPTY.

INBOUND ROUTE: FROM APPROVED TAXI RANK IN PORT SHEPSTONE NO PICK UP ONTO MAIN RD TO N2 NORTH BOUND AT ORIBI TOLL PLAZA, ONTO N3, TAKE OFF RAMP AT BHAMBATHA RD (OLD GREYTOWN RD), INTO CHURCH ST, RIGHT INTO EAST ST, LEFT INTO PIETERMARITZ ST LEFT INTO BOSHOFF ST RIGHT INTO CHURCH ST, RIGHT INTO OTTO ST, LEFT INTO PIETERMARITZ ST, LEFT INTO PINE ST, LEFT INTO CHURCH ST, RIGHT INTO WEST ST, LEFT INTO LANGALIBALELE ST, INTO OLD MARKET TO CHURCH ST RANK NO 3.

12.5 | PIETERMARITZBURG - ISIPINGO (ASSOCIATION LIMIT: MAXIMUM 10 VEHICLE PER DAY)

## **OUTBOUND ROUTE:**

FROM CHURCH ST RANK NO. 3 INTO OLD MARKET ST, INTO HENRIETTA ST, RIGHT INTO JABU NDLOVU ST, LEFT INTO CHIEF ALBERT LUTHULI ST, INTO ALAN PATON ST ONTO N3, ONTO N2 SOUTH BOUND, TAKE OFF AMP AT R102 PROSPECTON RD, TO APPROVED TAXI RANK AT ISIPINGO. INBOUND ROUTE: FROM APPROVED TAXI RANK AT ISIPINGO ONTO PROSPECTON ROAD ONTO N2 NORTH BOUND, ONTO N3, TAKE OFF RAMP AT BHAMBATHA RD (OLD GREYTOWN RD), INTO CHURCH ST, RIGHT INTO EAST ST, LEFT INTO PIETERMARITZ ST INTO LEFT INTO BOSHOFF ST RIGHT INTO CHURCH ST, RIGHT INTO OTTO ST, LEFT INTO PIETERMARITZ ST, LEFT INTO PINE ST, LEFT INTO CHURCH ST, RIGHT INTO WEST ST, LEFT INTO LANGALIBALELE ST, INTO OLD MARKET TO CHURCH ST RANK NO 3.

12.6 | PIETERMARITZBURG - KOKSTAD (ASSOCIATION LIMIT: MAXIMUM 15 VEHICLES PER DAY)

OUTBOUND ROUTE: FROM CHURCH ST RANK NO. 3 INTO OLD MARKET ST, INTO HENRIETTA ST, RIGHT INTO JABU NDLOVU ST, LEFT INTO CHIEF ALBERT LUTHULI ST, INTO ALAN PATON ST, LEFT INTO ALEXANDRA RD, ONTO RICHMOND RD ONTO R56, N2 SOUTH BOUND, TO APPROVED TAXI RANK IN KOKSTAD.

INBOUND ROUTE: FROM APPROVED TAXI RANK IN KOKSTAD ONTO N2 NORTH BOUND, ONTO R 56 ONTO RICHMOND RD, INTO ALEXANDRA RD, LEFT INTO CAMPS DRIFT RD, RIGHT ONTO EDENDALE RD, RIGHT INTO CHURCH ST, RIGHT INTO WEST ST, LEFT INTO LANGALIBALELE ST, LEFT INTO RETIEF ST, LEFT INTO CHURCH ST TO CHURCH ST RANK NO 3.

12.7 | PIETERMARITZBURG - UMZIMKHULU (ASSOCIATION LIMIT: MAXIMUM 8 VEHICLES PER DAY)

## OUTBOUND ROUTE:

FROM CHURCH ST RANK NO. 3 INTO OLD MARKET ST, INTO HENRIETTA ST, RIGHT INTO JABU NDLOVU ST, LEFT INTO CHIEF ALBERT LUTHULI ST, INTO ALAN PATON ST, LEFT INTO ALEXANDRA RD, ONTO RICHMOND RD ONTO R56, TO APPROVED TAXI RANK AT UMZIMKHULU.

INBOUND ROUTE: FROM APPROVED TAXI RANK AT UMZIMKHULU ONTO R 56 ONTO RICHMOND RD, INTO ALEXANDRA RD, LEFT INTO CAMPS DRIFT RD, RIGHT ONTO EDENDALE RD, RIGHT INTO CHURCH ST, RIGHT INTO WEST ST, LEFT INTO LANGALIBALELE ST, LEFT INTO RETIEF ST LEFT INTO CHURCH ST TO CHURCH ST RANK NO 3.

12.8 PIETERMARITZBURG - IXOPO (ASSOCIATION LIMIT: MAXIMUM 20 VEHICLES PER DAY)

## OUTBOUND ROUTE.

FROM CHURCH ST RANK NO. 3 INTO OLD MARKET ST, INTO HENRIETTA ST, RIGHT INTO JABU NDLOVU ST, LEFT INTO CHIEF ALBERT LUTHULI ST, INTO ALAN PATON ST, LEFT INTO ALEXANDRA RD, ONTO RICHMOND RD ONTO R56, TO APPROVED TAXI RANK AT IXOPO.

INBOUND ROUTE: FROM APPROVED TAXI RANK AT IXOPO ONTO R 56 ONTO RICHMOND RD, INTO ALEXANDRA RD, LEFT INTO CAMPS DRIFT RD, RIGHT ONTO EDENDALE RD, RIGHT INTO CHURCH ST, RIGHT INTO WEST ST, LEFT INTO LANGALIBALELE ST, LEFT INTO RETIEF ST LEFT INTO CHURCH ST TO CHURCH ST RANK NO 3.



LGKZNG48-2019-MAR

**REGION: ALL** 

12.9 PIETERMARITZBURG - RICHMOND (ASSOCIATION LIMIT: MAXIMUM 18 VEHICLES PER DAY)

#### OUTBOUND ROUTE:

FROM CHURCH ST RANK NO. 3 INTO OLD MARKET ST, INTO HENRIETTA ST, RIGHT INTO JABU NDLOVU ST, LEFT INTO CHIEF ALBERT LUTHULI ST, INTO ALAN PATON ST, LEFT INTO ALEXANDRA RD, ONTO RICHMOND RD ONTO R56, TO APPROVED TAXI RANK AT RICHMOND.

INBOUND ROUTE: FROM APPROVED TAXI RANK AT RICHMOND ONTO R 56 ONTO RICHMOND RD, INTO ALEXANDRA RD, LEFT INTO CAMPS DRIFT RD, RIGHT ONTO EDENDALE RD, RIGHT INTO CHURCH ST, RIGHT INTO WEST ST, LEFT INTO LANGALIBALELE ST, LEFT INTO RETIEF ST LEFT INTO CHURCH ST TO CHURCH ST RANK NO 3.

12.10 PIETERMARITZBURG - NEWCASTLE (ASSOCIATION LIMIT: 15 VEHICLES PER DAY)

OUTBOUND ROUTE: FROM CHURCH ST RANK NO 1. ONTO CHURCH ST, RIGHT INTO WEST ST, RIGHT INTO VICTORIA RD, LEFT INTO CHATTERTON RD, INTO TOWN BUSH RD ONTO N3 NORTH BOUND ONTO N11 TO APPROVED TAXI RANK AT NEWCASTLE.

INBOUND ROUTE: FROM APPROVED TAXI RANK AT NEWCASTLE ONTO N11, ONTO N3 SOUTH BOUND INTO OFF RAMP AT BHAMBATHA RD (GREYTOWN RD), INTO CHURCH ST, RIGHT INTO OTTO ST, LEFT INTO PIETERMARITZ ST, INTO PINE ST TO CHURCH ST RANK NO 1.

12.11 | PIETERMARITZBURG - LADYSMITH (ASSOCIATION LIMIT: 15 VEHICLES PER DAY)

OUTBOUND ROUTE: FROM CHURCH ST RANK NO 1. ONTO CHURCH ST, RIGHT INTO WEST ST, RIGHT INTO VICTORIA RD, LEFT INTO CHATTERTON RD, INTO TOWN BUSH RD ONTO N3 NORTH BOUND ONTO N11 TO APPROVED TAXI RANK AT LADYSMITH.

INBOUND ROUTE: FROM APPROVED TAXI RANK AT LADYSMITH ONTO N11 ONTO N3 SOUTH BOUND, ONTO OFF RAMP AT BHAMBATHA RD (GREYTOWN RD), INTO CHURCH ST, RIGHT INTO OTTO ST, LEFT INTO PIETERMARITZ ST, INTO PINE ST TO CHURCH ST RANK NO 1.

12.12 PIETERMARITZBURG - ESTCOURT (ASSOCIATION LIMIT: 11 VEHICLES PER DAY)

OUTBOUND ROUTE: FROM CHURCH ST RANK NO 1. ONTO CHURCH ST, RIGHT INTO WEST ST, RIGHT INTO VICTORIA RD, LEFT INTO CHATTERTON RD, INTO TOWN BUSH RD ONTO N3 NORTH BOUND, OFF RAMP AT ESTCOURT SOUTH, ONTO R103 TO APPROVED TAXI RANK AT ESTCOURT.

INBOUND ROUTE: FROM APPROVED TAXI RANK AT ESTCOURT ONTO R 103 ONTO N3 SOUTH BOUND AT ESCOURT SOUTH ON RAMP, ONTO OFF RAMP AT BHAMBATHA RD (GREYTOWN RD), INTO CHURCH ST, RIGHT INTO OTTO ST, LEFT INTO PIETERMARITZ ST, INTO PINE ST TO CHURCH ST RANK NO 1.

12.13 | PIETERMARITZBURG - BERGVILLE (ASSOCIATION LIMIT: MAXIMUM 6 VEHICLES PER DAY)

OUTBOUND ROUTE: FROM CHURCH ST RANK NO 1. ONTO CHURCH ST, RIGHT INTO WEST ST, RIGHT INTO VICTORIA RD, LEFT INTO CHATTERTON RD, INTO TOWN BUSH RD ONTO N3 NORTH BOUND, ONTO R74 TO APPROVED TAXI RANK AT BERGVILLE, NO PICK UP AND RETURN TO PIETERMARITZBURG EMPTY.

INBOUND ROUTE: FROM APPROVED TAXI RANK AT BERGVILLE NO PICK UP ONTO R74 ONTO N3 SOUTH BOUND ONTO OFF RAMP AT BHAMBATHA RD (GREYTOWN RD), INTO CHURCH ST, RIGHT INTO OTTO ST, LEFT INTO PIETERMARITZ ST, INTO PINE ST TO CHURCH ST RANK NO 1.

12.14 PIETERMARITZBURG - UNDERBERG VIA BULWER (ASSOCIATION LIMIT: MAXIMUM 12 VEHICLES PER DAY)

OUTBOUND ROUTE: FROM CHURCH ST TERMINAL NO 1 ONTO CHURCH ST, LEFT ONTO KEAT ST, INTO EDENDALE RD INTO MR 7, LEFT INTO R 617 DROP OFF AT APPROVED TAXI RANK IN BULWER CONTINUE ON R617 TO APPROVED TAXI RANK IN UNDERBURG.

INBOUND ROUTE: FROM APPROVED TAXI RANK IN UNDERBURG ONTO R 617 TO APPROVED TAXI RANK AT BULWER. NO DROP OFF, ONLY PICK UP AT BULWER TAXI RANK, PROCEED ALONG R 617, LEFT INTO MR7 INTO EDENDALE RD, RIGHT INTO CHURCH ST, LEFT INTO EAST ST, LEFT INTO PIETERMARITZ ST, LEFT INTO PINE ST TO CHURCH ST TERMINAL NO 1.



LGKZNG48-2019-

MAR **REGION: ALL** 12.15 PIETERMARITZBURG - MATATIELE (ASSOCIATION LIMIT: MAXIMUM 20 VEHICLES PER DAY) **OUTBOUND ROUTE:** FROM CHURCH ST RANK NO. 2 ONTO CHURCH ST, LEFT INTO KEAT ST, INTO EDENDALE RD, LEFT INTO CAMPS DRIFT RD, RIGHT INTO ALEXANDRA RD, INTO RICHMOND RD, INTO R 56 INTO N2 BACK ONTO R 56 TO APPROVED TAXI RANK AT MATATIELE. INBOUND ROUTE: FROM APPROVED TAXI RANK AT MATATIELE ONTO R 56 ONTO N2 ONTOR 56 INTO RICHMOND RD, INTO ALEXANDRA RD, LEFT INTO CAMPS DRIFT RD, RIGHT INTO EDENDALE RD, RIGHT INTO CHURCH ST, RIGHT INTO WEST ST, LEFT INTO LANGILEBALELE LEFT INTO OLD MARKET LEFT INTO CHURCH ST, RIGHT INTO OTTO ST, LEFT INTO PIETERMARITZ ST, LEFT INTO PINE ST, TO CHURCH ST RANK NO 2. PIETERMARITZBURG - GREYTOWN (ASSOCIATION LIMIT: 25 VEHICLES PER DAY) 12.16 OUTBOUND ROUTE: FROM DORPSPRUIT TAXI TERMINAL ONTO BHAMBATHA RD ONTO R33 TO APPROVED TAXI RANK IN GREYTOWN. INBOUND ROUTE: FROM APPROVED TAXI RANK IN GREYTOWN ONTO R33 ONTO BHAMBATHA RD INTO CHURCH ST, LEFT INTO WEST ST LEFT INTO LANGALIBALELE ST LEFT INTO EAST ST, RIGHT INTO CHURCH ST, INTO BHAMBATHA RD TO DORPSPRUIT TAXI TERMINAL. 12.17 PIETERMARITZBURG - KRANSKOP (ASSOCIATION LIMIT: MAXIMUM 10 VEHICLES PER DAY) OUTBOUND ROUTE: FROM DORPSPRUIT TAXI TERMINAL ONTO BHAMBATHA RD ONTO R33 ONTO R74 TO APPROVED TAXI RANK IN KRANSKOP. INBOUND ROUTE: FROM APPROVED TAXI RANK IN KRANSKOP ONTO R74 ONTO R33 ONTO BHAMBATHA RD INTO CHURCH ST, LEFT INTO WEST ST LEFT INTO LANGALIBALELE ST LEFT INTO EAST ST, RIGHT INTO CHURCH ST, INTO BHAMBATHA RD TO DORPSPRUIT TAXI TERMINAL 12.18 PIETERMARITZBURG - NEW HANOVER (ASSOCIATION LIMIT: MAXIMUM 10 VEHICLES PER DAY) **OUTBOUND ROUTE:** FROM DORPSPRUIT TAXI TERMINAL ONTO BHAMBATHA RD ONTO R33 TO APPROVED TAXI RANK AT

NEW HANOVER, NO PICK UP OF PASSENGERS AND RETURN TO PIETERMARITZBURG EMPTY.

INBOUND ROUTE: FROM APPROVED TAXI RANK IN NEW HANOVER NO PICK UP PASSENGERS ONTO R33 ONTO BHAMBATHA RD INTO CHURCH ST, LEFT INTO WEST ST LEFT INTO LANGALIBALELE ST LEFT INTO EAST ST, RIGHT INTO CHURCH ST, INTO BHAMBATHA RD TO DORPSPRUIT TAXI TERMINAL.

PIETERMARITZBURG - MOOI RIVER (ASSOCIATION LIMIT: MAXIMUM 10 VEHICLES PER DAY) 12.19

OUTBOUND ROUTE: FROM DORPSRUIT TAXI TERMINAL ONTO BHAMBATHA RD ONTO N3 NORTHBOUND TO APPROVED TAXI RANK AT MOOI RIVER.

INBOUND ROUTE: FROM APPROVED TAXI RANK AT MOOI RIVER ONTO N3 SOUTHBOUND TO BHAMBATHA RD INTO CHURCH ST, RIGHT INTO OTTO ST, LEFT INTO PIETERMARITZ ST, LEFT INTO PINE ST, LEFT INTO CHURCH ST, RIGHT INTO WEST ST, LEFT INTO LANGALIBALELE ST LEFT INTO EAST ST, RIGHT INTO CHURCH ST TO DORPSPRUIT TAXI TERMINAL.

12.20 PIETERMARITZBURG – HARRISMITH

**OUTBOUND ROUTE:** 

FROM CHURCH ST RANK NO 1. ONTO CHURCH ST, RIGHT INTO WEST ST, RIGHT INTO VICTORIA RD, LEFT INTO CHATTERTON RD, INTO TOWN BUSH RD ONTO N3 NORTH BOUND, TO APPROVED TAXI RANK AT HARRISMITH,

NO PICK UP OF PASSENGERS AND RETURN TO PIETERMARITZBURG EMPTY.

INBOUND ROUTE:

FROM APPROVED TAXI RANK AT HARRISMITH (NO PICK UP OF PASSENGERS) ONTO N3 SOUTH BOUND ONTO OFF RAMP AT BHAMBATHA RD (GREYTOWN RD), INTO CHURCH ST, RIGHT INTO OTTO ST, LEFT INTO PIETERMARITZ ST, INTO PINE ST TO CHURCH ST RANK NO 1.

12.21 CHARTER SERVICE

> FROM APPROVED TAXI RANK IN PIETERMARITZBURG TO POINTS WITHIN THE PROVINCE OF KWAZULU-NATAL ONLY. NO PICKING UP OR SETTING DOWN OF PASSENGERS EN ROUTE.



LGKZNG48-2019-MAR

**REGION: ALL** 

12.22 APPLICABLE TO ALL ROUTES - NO DROPPING OFF EN ROUTE UNLESS SCONDITIONS/RESTRICTIONS

PASSENGERS MAY BE PICKED UP AND/OR SET DOWN ONLY AT DESIGNATED TAXI RANK OR TAXI STOP, WHICH SHALL EXCLUDE BUS STOPS.

ENTRY OR RANKING ON PRIVATE PROPERTY IS NOT PERMITTED WITHOUT PERMISSION OF THE LANDLORD, A COPY OF WHICH MUST BE SUPPLIED TO THE BOARD BEFORE ISSUE OPERATING LICENSE.

WITHOUT HAVING ENTERED INTO AN AGREEMENT WITH OTHER OPERATORS ON A COMMON ROUTE, AS CONTEMPLATED BY SECTION 88 (2) (B) OF ACT 22 OF 2000, THE PICKING UP OR SETTING DOWN OF PASSENGERS ON SUCH ROUTE IS NOT PERMITTED. A COPY OF SUCH AGREEMENT MUST BE SUPPLIED TO THE BOARD.

AT RANKS, WHETHER ON -STREET OR OFF-STREET, ONLY THE TAXIS THAT CAN BE ACCOMMODATED IN THE DEMARCATED AREA MAY OCCUPY THE RANK, EXCESS VEHICLES MUST HOLD ELSEWHERE AT DESIGNATED HOLDING AREAS.

RANK PERMITS OR LETTERS OF AUTHORITY MUST BE PRODUCED IN RESPECT OF ALL RANKS IN MUNICIPAL ARREARS, IN PARTICULAR MAJOR TOWNS AND CITIES.

THE ALLOCATION OF ANY ROUTE OR PORTION OF A ROUTE IS SUBJECT TO THE CONDITION THAT IT HAS BEEN APPROVED AND ALLOCATED IN GOOD FAITH AND THAT SUCH ROUTE WILL BE INVALID SHOULD IT TRANSPIRE THAT THE ROUTE OR PORTION THEREOF WILL, OR HAS CAUSED CONFLICT DUE TO IT HAVING BEEN APPROVED BASED ON INCORRECT OR FALSE INFORMATION SUPPLIED TO THE BOARD OR AS A RESULT OF AN ERROR. IN SUCH INSTANCE THE OPERATING LICENSE MUST BE RETURNED TO THE BOARD FOR CORRECTION.

THE VEHICLE MUST BE COVERED BY MOTOR VEHICLE INSURANCE AS WELL AS PERSONAL LIABILITY INSURANCE.

PECIFIED.



LGKZNG48-2019-MAR

**REGION: ALL** 

1) Application Number: APP0109422

3) Applicant: M NKOSI ID NO. 8101285543086

Association: GINGINDLOVU TAXI ASSOCIATION

5) Existing Licence Holder: B NKOSI

ID NO. 4806125775086

2) Gazette Number: LGKZNG48-2019-MAR

4) Applicant Address: P O BOX 53 GINGINDLOVU

3800

6) Existing Licence Holder Address:

PO BOX 53 GINGINDLOVU

3800

7) Type of application: DECEASED TRANSFER AND NEW

**OPERATING LICENCE** 

Vehicle Type: MINIBUS

11) Region: UTHUNGULU

**Operating Licence Number:** LKNKZN0115698

**10)** 1 X 13 (SEATED) + 0 (STANDING)

12.1 GINGINDLOVU TO MANDINI

FROM GINGINDLOVU TAXI RANK TAKE RIGHT REACH R102 PROCEED PASS AMATIKULU SUGAR MILL UNTIL P224 PROCEED PASS ISITHEBE INDUSTRY PROCEED TURN RIGHT TO GCALEKA, PROCEED TAKE RIGHT UNTIL YOU REACH MANDINI SUNDUMBILI TAXI RANK OFF LOAD AND LOAD THE PASSENGERS DIRECT AND RETURN ALONG THE SAME ROUTE.

8)

12.2 GINGINDLOVU TO STANGER

FROM GINGINDLOVU TAXI RANK R102, TAKE RIGHT OFF RAMP PROCEED TUGELA MOUTH, MANDINI 25, TURN LEFT, TURN RIGHT, R102, CROSS TUGELA RIVER, TAKE GREYTOWN ROAD R74, TAKE RIGHT, REACH KING SHAKA ROAD, TURN LEFT REACH STANGER TAXI RANK, OFF LOAD AND LOAD THE PASSENGERS DIRECT AND RETURN ALONG THE SAME ROUTE.

12.3 GINGINDLOVU TO DURBAN

FROM GINGINDLOVU TAXI RANK, TAKE RIGHT TO R102 PROCEED UNTIL SIBIYA, M4 TAKE M41 GATEWAY, TURN LEFT, REACH M25 INANDA R102 NORTH COAST, N3 DURBAN, TURN LEFT REACH DURBAN CITY TAKE M4 REACH TAKE LEFT, ALBERT STREET, PROCEED REACH R102 MNGENI ROAD, KOLLING STREET, TURN LEFT, TAKE R102, TURN RIGHT TO FIRST AVENUE, LOAD, TAKE RIGHT ARGLE ROAD, READ ROAD, M17, M4 NORTH COAST BEACHES N3, LEOPOLD STREET, TURN RIGHT WARWICK AVEUNUE, BEREA MARKET, PROCEED UNTIL YOU REACH DURBAN STATION DIRECT AND RETURN.

12.4 GINGINDLOVU TO ESHOWE

FROM GINGINDLOVU TAXI RANK, TAKE LEFT R102, PROCEED TO R66 TAKE KANGELA STREET, BUSINESS CENTRE OSBORN ROAD, TURN LEFT, ESHOWE RAILWAY LINE AND TAKE LEFT REACH THE MAIN ROAD TO THE TAXI RANK OFF LOAD AND LOAD DIRECT AND RETURN ALONG THE SAME ROUTE.

12.5 GINGINDLOVU TAXI RANK TO MTUNZINI

FROM GINGINDLOVU TAXI RANK, TAKE LEFT R102, TAKE LEFT R66, REACH T JUNCTION, TURN RIGHT R102, TURN RIGHT REACH MTUNZINI TAXI RANK OFF LOAD AND LOAD THE PASSENGERS DIRECT AND RETURN ALONG THE SAME ROUTE.

12.6 GINGINDLOVU TO EMPANGENI

FROM GINGINDLOVU TAXI RANK, R102 TAKE LEFT R66, REACH T JUNCTION, TURN RIGHT PROCEED, CROSS UMLALAZI BRIDGE, GO STRAIGHT TO TAKE R102, TAKE RIGHT REACH EMPANGENI TAXI RANK OFF LOAD AND LOAD THE PASSENGERS DIRECT AND RETURN ALONG THE SAME ROUTE.

12.7 GINGINDLOVU TO MELMOTH

FROM GINGINDLOVU TAXI RANK, TAKE LEFT R102 AND TAKE LEFT R66, GO STRAIGHT AND REACH THE RIGHT, TURN REINHOLD STREET, PIET RETIEF STREET, TAKE RIGHT TO VICTORIA STREET, GO STRAIGHT, REACH MELOMOTH TAXI RANK OFF LOAD AND LOAD THE PASSENGERS DIRECT AND RETURN ALONG THE SAME ROUTE.



LGKZNG48-2019-MAR

**REGION: ALL** 

	REGION: ALL
12.8	GINGINDLOVU TO EMABHOKWENI
	FROM GINGINDLOVU TAXI RANK, TAKE LEFT TO R102, PROCEED TO STOP STREET, TAKE LEFT TO R66 PROCEED REACH INCINYANE, TURN RIGHT INTO D1656, PROCEED TO EMABHOKWENI OFF LOAD AND LOAD THE PASSENGERS DIRECT AND RETURN ALONG THE SAME ROUTE.
12.9	GINGINDLOVU TO ENHLANGENYUKE
	FROM GINGINDLOVU TAXI RANK, TURN LEFT INTO R102, REACH STOP STREET, TURN LEFT TO R66, REACH T-JUNCTION TURN RIGHT TO R102 PROCEED PASS INYEZANE RIVER MASUNDWINI PROCEED TURN LEFT TO P240 PROCEED REACH D1553 PROCEED UNTIL YOU REACH D1552 TO ENHLANGENYUKE OFFLOAD, AND LOAD THE PASSENGERS DIRECT AND RETURN ALONG THE SAME ROUTE.
12.10	GINGINDLOVU TO OBANJENI
	FROM GINGINDLOVU TAXI RANK TURN LEFT TO R102 PROCEED REACH STOP STREET, TURN LEFT TO R66 PROCEED REACH T JUNCTION TURN RIGHT TO R102 PROCEED PASS INYEZANE RIVER PASS AMASUNDWINI PROCEED REACH P240 PROCEED TURN LEFT REACH D1659 TO OBANJENI OFFLOAD AND LOAD THE PASSENGERS DIRECT AND RETURN ALONG THE SAME ROUTE.
12.11	GINGINDLOVU TO SALVESHE
	FROM GINGINDLOVU TAXI RANK TURN RIGHT TO R102 PROCEED TURN RIGHT PROCEED TO AMATIKULU SUBURBS REACH THE CROSSING TURN RIGHT TO D134 TO SALVESHE OFF LOAD AND LOAD THE PASSENGERS DIRECT AND RETURN ALONG THE SAME ROUTE.
12.12	GINGINDLOVU TO EMHLUBULWENI
	FROM GINGINDLOVU TAXI RANK TURN RIGHT R102 PROCEED TO AMATIKULU BRIDGE TURN LEFT REACH P23 GO UP STRAIGHT REACH KWAMHLONGO STOP TURN LEFT REACH O719 PROCEED REACH A2539 TO EMHLUBULWENI OFF LOAD THE PASSENGERS DIRECT AND RETURN ALONG THE SAME ROUTE.
12.13	GINGINDLOVU TO DOKODWENI NQUTSHININGULULE MBIZIBELWE
	FROM GINGINDLOVU TAXI RANK MAIN STREET TURN LEFT TO R102 REACH THE STOP STREET TURN RIGHT ROAD R66 PROCEED TO DOKODWENI TOLL PLAZA OFF LOAD AND LOAD PASSENGERS DIRECT AND RETURN ALONG THE SAME ROUTE.



LGKZNG48-2019-MAR

**REGION: ALL** 

1) **Application Number: APP0109446** 

3) Applicant: TG XOLO ID NO. 6206120618084

Association: BAMBANANI TAXI ASSOCIATION(KZN)

**Existing Licence Holder: MM XOLO** 

ID NO. 6208175763088

2) Gazette Number: LGKZNG48-2019-MAR

4) **Applicant Address:** PO BOX 48505 **MUNSTER** 4278

6) **Existing Licence Holder Address:** 

PO BOX 48505 **KWANDANDLOVU KZN KWA-ZULU NATAL** 

4278

Type of application: RENEWAL AND DECEASED

8) Operating Licence Number: LKNKZN0153942

Vehicle Type: MINIBUS 10)

11) Region: UGU-OGWINI

TRANSFER

7)

1 X 12 (SEATED) + 0 (STANDING)

#### 12.1 PORT EDWARD / BRAEMAR/IZINGOLWENI/ MARGATE ROUTE

STARTING POINT - BREAMER ROAD, IZINGOLWENI, PORT EDWARD TURN LEFT INTO BREAMER ROAD. PROCEED ALONG BREAMER ROAD TOWARDS IZINGOLWENI, TURN RIGHT- GRAVEL ROAD BREAMER /NZIMAKWE ROAD, ENKONENI STORE- DROP OFF AND PICK UP, PROCEED ALONG GRAVEL ROAD -ENKONENI TOWARDS NZIMAKWE, PROCEED ALONG, PASS ENTABENI SCHOOL, PROCEED SOMPISI STORE, TURN LEFT D861 TO WOZA, PROCEED TO BHAMBULA TAXI RANK, THONGASI ROAD TOWARDS PORT EDWARD, PROCEED PASS THONGASI SCHOOL, THONGASI TAXI RANK, BALULA ROAD, TURN RIGHT TOWARDS PORT EDWARD TAXI RANK, SAME ROUTINE BACK.

12.2 PORT EDWARD TO WOZA / NZIMAKWE ROUTE.

> FROM PORT EDWARD TAXI RANK TURN RIGHT INTO MAIN ROAD ROBOT, PROCEED R61 TOLL TOWARDS MARGATE, PROCEED R61 PALM BEACH, TURN LEFT TOWARDS IZINGOLWENI. NZIMAKWE ROAD ---TARR ROAD, PROCEED TO MUNSTER ROAD ?MUNSTER SHOPPING CENTRE, TURN RIGHT INTO IZINGOLWENI GRAVEL ROAD PASS JERICHO STORE PICK UP AND DROP OFF AT GATE STORE. THONGASI ROAD D1097, TURN RIGHT D0861- WOZA ROAD, PROCEED STRAIGHT ALONG WOZA ROADD, TURN LEFT TO PORT EDWARD TAXI RANK.

12.3 PORT EDWARD - XOLO/ GCILIMA ROUTE

> FROM PORT EDWARD / XOLO/ GCILIMA ROUTEPORT EDWARD TAXI RANK TOWARDS XOLO ROUTE TRIBAL AREA, PORT EDWARD/ IZINGOLWENI TARR ROAD, TURN RIGHT PENDUKA TOWARDS GCILIMA AND MARGATE TAXI RANK, PROCEED WITH GRAVEL ROAD --- PENDUKA MANZAMHLOPHE GRAVEL ROAD, PROCEED PASS JABULANI STORE D1095 GRAVEL XOLO SERVICE GRAVEL ROAD, PROCEED ALONG TOWARDS GCILIMA, KWA MKHIZE STORE ? DROP OFF AND PICK UP, TURN LEFT TO D1092 NKOTHANENI, TURN AROUND AT NKOTHANENI/THUTHUKA TAXI RANK, TURN RIGHT OKHUSHWINI GRAVEL ROAD, THOKOTHE ROAD SERVICE DELIHLAZO TAXI RANK, TURN AROUND SAME BACK.

12.4 PORT EDWARD TO PORT SHEPSTONE

> FROM PORT EDWARD TAXI RANK TURN RIGHT TO THE ROBOT, AT THE ROBOT TURN LEFT TO R61 AND PROCEED WITH R61 TOWARDS MUNSTER PICK UP AND DROP OFF AT MUNSTER. PROCEED TO TRAFALGAR PICK UP AND DROP OFF AND PROCEED TOWARDS SAN LAMEER PICK UP AND DROP OFF MARINA BEACH PROCEED TOWARDS SOUTHBROOM BUS STOP PICK UP AND DROP. PROCEED STRAIGHT WITH R61, TURN LEFT TO ALFORD ROAD AND TURN RIGHT WITH ALFORD TO R620. PROCEED WITH R620 MARINE DRIVE TO MANABA PICK UP AND DROP OFF AT MANABA BUS STOP PROCEED WITH MARINE DRIVE UVONGO PICK UP AND DROP OFF UVONGO BUS STOP, PROCEED TO ST MICHAELS PICK UP AND DROP OFF AT ST MICHAELS, PROCEED TO SHELLY BEACH STOP AT ABRI SPIES PICK UP AND DROP OFF, PROCEED WITH MARINE DRIVE TOWARDS MC DONALDS FARM STOP AND DROP OFF PORT SHEPSTONE TECHNIKON PROCEED WITH R61TURN RIGHT AT QUARRY ROAD INTERSECTION TURN LEFT IN BAZLEY ROAD TURN LEFT INTO CORNNER ROAD TURN RIGHT IN MC ARTHUR STREET TURN RIGHT IN DENNIS SHEPSTONE TURN LEFT IN RYDER STREET ACROSS NELSON MANDELA INTO PORT SHEPSTONE TAXI RANK SAME ROUTE BACK TO PORT EDWARD. (CHANGE OF STARTING POINT) AS PER THE DECISION OF THE BOARD.



LGKZNG48-2019-MAR

**REGION: ALL** 

## **12.5** PORT EDWARD TO MARGATE.

FROM PORT EDWARD TAXI RANK TURN RIGHT TO THE ROBOT, AT THE ROBOT TURN LEFT TO R61 AND PROCEED WITH R61 TOWARDS MUNSTER PICK UP AND DROP OFF AT MUNSTER, PROCEED TO TRAFALGAR PICK UP AND DROP OFF AND PROCEED TOWARDS SAN LAMEER PICK UP AND DROP OFF MARINA BEACH PROCEED TOWARDS SOUTHBROOM BUS STOP PICK UP AND DROP OFF, PROCEED STRAIGHT WITH R61, TURN LEFT TO ALFORD ROAD AND TURN RIGHT WITH ALFORD TO R620, PROCEED WITH R620 TO EMOYENI TAXI RANK, SAME ROUTE BACK TO THE RANK.

12.6 GCILIMA TO MARGATE GCILIMA TAXI RANK.

FROM GCILIMA R-D MARGATE, SERVICE TURN LEFT NKAMPINI-MBAMBI HIGH SCHOOL PICK UP DROP OFF MQADI STOPPING ZONE, TURN RIGHT D203- BHOKODISA, STOP AT MHLABULUNGILE SCHOOL, THANDOKUHLE STORE/SHAKA STORE DROP OFF AND PICK UP, PROCEED ALONG D203, TURN LEFT R61 TOWARDS MARGATE, TURN LEFT AT RAMSGATE TURN OFF, TURN RIGHT AT ALFORD AVENUE, TURN LEFT IN MARINE DRIVE, TURN INTO EMOYENI TAXI RANK, RETURN SAME BACK TO GCILIMA.

**12.7** MYUTSHINI TO MARGATE.

FROM MVUTSHINI STAR POINTS TAXI RANK, PROCEED WITH GRAVEL ROAD TO MANKUNTSHANE PICK UP AT MBHELE BUS STOP, TURN RIGHT TO D1091 AT BANGUNI STORE PICK UP BANGUNI STORE, PROCEED THEN TURN LEFT INTO GRAVEL ROAD OATLANDS TOWARDS GAMALAKHE, TURN RIGHT INTO FASCADALE ROAD TO RAMSGATE PICK UP AND DROP OFF RAMSGATE TURN LEFT WITH R620 TO MARGATE-PROCEED WITH MARINE DRIVE TURN RIGHT TO MARGATE TAXI RANK, SAME ROUTE BACK TO MVUTSHINI.

**12.8** 8.GCILIMA ROUTE TO MARGATE.

FROM GCILIMA TAXI RANK, GCILIMA ROAD, MARGATE SERVICE TURN LEFT NKAMPINI MBAMBI HIGH SCHOOL PICK UP AND DROP OFF, MQADI STOPPING ZONE TURN RIGHT D203 BHOKODISA, STOP AT MHLABULUNGILE SCHOOL, THANDOKUHLE / SHAKA STORE DROP OFF AND PICK UP, PROCEED ALONG D203, TURN LEFT AT R61 TOWARDS MARGATE, TURN LEFT AT RAMSGATE TURN OFF, TURN LEFT IN MARINE DRIVE, TURN RIGHT INTO EMOYENI TAXI RANK, AND RETURN OPPOSITE ROUTE BACK.

12.9 LAMONT ROUTE- MARGATE .

FROM MANKUNTSHANE RANK, TURN RIGHT GRAVEL ROAD D1091, STOP MLONDE HIGH SCHOOL, PROCEED ALONG D1091 GRAVEL ROAD, DLAMINI STOP PICK UP AND DROP OFF, MTHOMBOTHI SCHOOL STOPPING ZONE, PROCEED ALONG TO LUDIMALA CLINIC --- PICK UP AND DROP OFF ZONE, LAMONT BIG STOP? DROP OFF AND PICK UP? DIP TANK, TURN OFF TO SERVICE ROAD NGWEMABALA, TURN TOWARDS SUNDUZA TAXI RANK. USE THE SAME ROUTE BACK TO MARGATE TAXI RANK AND RETURN.



LGKZNG48-2019-MAR

**REGION: ALL** 

1) **Application Number: APP0109451** 

3) Applicant: TG XOLO ID NO. 6206120618084

Association: BAMBANANI TAXI ASSOCIATION(KZN)

**Existing Licence Holder: MM XOLO** 

ID NO. 6208175763088

2) Gazette Number: LGKZNG48-2019-MAR

4) Applicant Address: PO BOX 48505 **MUNSTER** 4278

6) **Existing Licence Holder Address:** 

PO BOX 48505 MUNSTER **KWA-ZULU NATAL** 4278

Type of application: RENEWAL AND DECEASED

TRANSFER

Vehicle Type: MINIBUS

**Operating Licence Number:** 

LGKZN1003000324

1 X 15 (SEATED) + 0 (STANDING) 10)

11) Region: UGU-OGWINI

12.1 PORT EDWARD TO WOZA / NZIMAKWE ROUTE.

> FROM PORT EDWARD TAXI RANK TURN RIGHT INTO MAIN ROAD ROBOT, PROCEED R61 TOLL TOWARDS MARGATE, PROCEED R61 PALM BEACH, TURN LEFT TOWARDS IZINGOLWENI. NZIMAKWE ROAD ---TARR ROAD, PROCEED TO MUNSTER ROAD ?MUNSTER SHOPPING CENTRE, TURN RIGHT INTO IZINGOLWENI GRAVEL ROAD PASS JERICHO STORE PICK UP AND DROP OFF AT GATE STORE. THONGASI ROAD D1097, TURN RIGHT D0861- WOZA ROAD, PROCEED STRAIGHT ALONG WOZA ROADD, TURN LEFT TO PORT EDWARD TAXI RANK.

12.2 PORT EDWARD - XOLO/ GCILIMA ROUTE

> FROM PORT EDWARD / XOLO/ GCILIMA ROUTEPORT EDWARD TAXI RANK TOWARDS XOLO ROUTE TRIBAL AREA, PORT EDWARD/ IZINGOLWENI TARR ROAD, TURN RIGHT PENDUKA TOWARDS GCILIMA AND MARGATE TAXI RANK, PROCEED WITH GRAVEL ROAD --- PENDUKA MANZAMHLOPHE GRAVEL ROAD, PROCEED PASS JABULANI STORE D1095 GRAVEL XOLO SERVICE GRAVEL ROAD, PROCEED ALONG TOWARDS GCILIMA, KWA MKHIZE STORE? DROP OFF AND PICK UP, TURN LEFT TO D1092 NKOTHANENI, TURN AROUND AT NKOTHANENI/THUTHUKA TAXI RANK, TURN RIGHT OKHUSHWINI GRAVEL ROAD, THOKOTHE ROAD SERVICE DELIHLAZO TAXI RANK, TURN AROUND SAME BACK.

12.3 PORT EDWARD TO PORT SHEPSTONE

> FROM PORT EDWARD TAXI RANK TURN RIGHT TO THE ROBOT, AT THE ROBOT TURN LEFT TO R61 AND PROCEED WITH R61 TOWARDS MUNSTER PICK UP AND DROP OFF AT MUNSTER. PROCEED TO TRAFALGAR PICK UP AND DROP OFF AND PROCEED TOWARDS SAN LAMEER PICK UP AND DROP OFF MARINA BEACH PROCEED TOWARDS SOUTHBROOM BUS STOP PICK UP AND DROP. PROCEED STRAIGHT WITH R61, TURN LEFT TO ALFORD ROAD AND TURN RIGHT WITH ALFORD TO R620, PROCEED WITH R620 MARINE DRIVE TO MANABA PICK UP AND DROP OFF AT MANABA BUS STOP PROCEED WITH MARINE DRIVE UVONGO PICK UP AND DROP OFF UVONGO BUS STOP, PROCEED TO ST MICHAELS PICK UP AND DROP OFF AT ST MICHAELS, PROCEED TO SHELLY BEACH STOP AT ABRI SPIES PICK UP AND DROP OFF, PROCEED WITH MARINE DRIVE TOWARDS MC DONALDS FARM STOP AND DROP OFF PORT SHEPSTONE TECHNIKON PROCEED WITH R61TURN RIGHT AT QUARRY ROAD INTERSECTION TURN LEFT IN BAZLEY ROAD TURN LEFT INTO CORNNER ROAD TURN RIGHT IN MC ARTHUR STREET TURN RIGHT IN DENNIS SHEPSTONE TURN LEFT IN RYDER STREET ACROSS NELSON MANDELA INTO PORT SHEPSTONE TAXI RANK SAME ROUTE BACK TO PORT EDWARD. (CHANGE OF STARTING POINT) AS PER THE DECISION OF THE BOARD.

12.4 MVUTSHINI TO MARGATE.

> FROM MVUTSHINI STAR POINTS TAXI RANK, PROCEED WITH GRAVEL ROAD TO MANKUNTSHANE PICK UP AT MBHELE BUS STOP, TURN RIGHT TO D1091 AT BANGUNI STORE PICK UP BANGUNI STORE, PROCEED THEN TURN LEFT INTO GRAVEL ROAD OATLANDS TOWARDS GAMALAKHE, TURN RIGHT INTO FASCADALE ROAD TO RAMSGATE PICK UP AND DROP OFF RAMSGATE TURN LEFT WITH R620 TO MARGATE-PROCEED WITH MARINE DRIVE TURN RIGHT TO MARGATE TAXI RANK, SAME ROUTE BACK TO MVUTSHINI.



LGKZNG48-2019-MAR

**REGION: ALL** 

## **12.5** 8.GCILIMA ROUTE TO MARGATE.

FROM GCILIMA TAXI RANK, GCILIMA ROAD, MARGATE SERVICE TURN LEFT NKAMPINI MBAMBI HIGH SCHOOL PICK UP AND DROP OFF, MQADI STOPPING ZONE TURN RIGHT D203 BHOKODISA, STOP AT MHLABULUNGILE SCHOOL, THANDOKUHLE / SHAKA STORE DROP OFF AND PICK UP, PROCEED ALONG D203, TURN LEFT AT R61 TOWARDS MARGATE, TURN LEFT AT RAMSGATE TURN OFF, TURN LEFT IN MARINE DRIVE, TURN RIGHT INTO EMOYENI TAXI RANK, AND RETURN OPPOSITE ROUTE BACK.

12.6 LAMONT ROUTE- MARGATE .

FROM MANKUNTSHANE RANK, TURN RIGHT GRAVEL ROAD D1091, STOP MLONDE HIGH SCHOOL, PROCEED ALONG D1091 GRAVEL ROAD, DLAMINI STOP PICK UP AND DROP OFF, MTHOMBOTHI SCHOOL STOPPING ZONE, PROCEED ALONG TO LUDIMALA CLINIC --- PICK UP AND DROP OFF ZONE, LAMONT BIG STOP? DROP OFF AND PICK UP? DIP TANK, TURN OFF TO SERVICE ROAD NGWEMABALA, TURN TOWARDS SUNDUZA TAXI RANK. USE THE SAME ROUTE BACK TO MARGATE TAXI RANK AND RETURN.

**12.7** PORT EDWARD TO MARGATE.

FROM PORT EDWARD TAXI RANK TURN RIGHT TO THE ROBOT, AT THE ROBOT TURN LEFT TO R61 AND PROCEED WITH R61 TOWARDS MUNSTER PICK UP AND DROP OFF AT MUNSTER, PROCEED TO TRAFALGAR PICK UP AND DROP OFF AND PROCEED TOWARDS SAN LAMEER PICK UP AND DROP OFF MARINA BEACH PROCEED TOWARDS SOUTHBROOM BUS STOP PICK UP AND DROP OFF, PROCEED STRAIGHT WITH R61, TURN LEFT TO ALFORD ROAD AND TURN RIGHT WITH ALFORD TO R620, PROCEED WITH R620 TO EMOYENI TAXI RANK, SAME ROUTE BACK TO THE RANK.

**12.8** GCILIMA TO MARGATE GCILIMA TAXI RANK.

FROM GCILIMA R-D MARGATE, SERVICE TURN LEFT NKAMPINI-MBAMBI HIGH SCHOOL PICK UP DROP OFF MQADI STOPPING ZONE, TURN RIGHT D203- BHOKODISA, STOP AT MHLABULUNGILE SCHOOL, THANDOKUHLE STORE/SHAKA STORE DROP OFF AND PICK UP, PROCEED ALONG D203, TURN LEFT R61 TOWARDS MARGATE, TURN LEFT AT RAMSGATE TURN OFF, TURN RIGHT AT ALFORD AVENUE, TURN LEFT IN MARINE DRIVE, TURN INTO EMOYENI TAXI RANK, RETURN SAME BACK TO GCILIMA.

12.9 PORT EDWARD / BRAEMAR/IZINGOLWENI/ MARGATE ROUTE

STARTING POINT – BREAMER ROAD, IZINGOLWENI, PORT EDWARD TURN LEFT INTO BREAMER ROAD. PROCEED ALONG BREAMER ROAD TOWARDS IZINGOLWENI, TURN RIGHT- GRAVEL ROAD BREAMER /NZIMAKWE ROAD, ENKONENI STORE- DROP OFF AND PICK UP, PROCEED ALONG GRAVEL ROAD – ENKONENI TOWARDS NZIMAKWE, PROCEED ALONG, PASS ENTABENI SCHOOL, PROCEED SOMPISI STORE, TURN LEFT D861 TO WOZA, PROCEED TO BHAMBULA TAXI RANK, THONGASI ROAD TOWARDS PORT EDWARD, PROCEED PASS THONGASI SCHOOL, THONGASI TAXI RANK, BALULA ROAD, TURN RIGHT TOWARDS PORT EDWARD TAXI RANK, SAME ROUTINE BACK.



LGKZNG48-2019-MAR

**REGION: ALL** 

1) **Application Number: APP0109452** 

3) Applicant: TG XOLO ID NO. 6206120618084

Association: BAMBANANI TAXI ASSOCIATION(KZN)

**Existing Licence Holder: MM XOLO** 

ID NO. 6208175763088

2) Gazette Number: LGKZNG48-2019-MAR

4) Applicant Address: PO BOX 48505 **MUNSTER** 4278

6) **Existing Licence Holder Address:** 

PO BOX 48505 MUNSTER **KWA-ZULU NATAL** 4278

Type of application: RENEWAL AND DECEASED

TRANSFER

Vehicle Type: MINIBUS

**Operating Licence Number:** 

LGKZN1003000117

10) 1 X 15 (SEATED) + 0 (STANDING)

11) Region: UGU-OGWINI

12.1 PORT EDWARD TO WOZA / NZIMAKWE ROUTE.

> FROM PORT EDWARD TAXI RANK TURN RIGHT INTO MAIN ROAD ROBOT, PROCEED R61 TOLL TOWARDS MARGATE, PROCEED R61 PALM BEACH, TURN LEFT TOWARDS IZINGOLWENI. NZIMAKWE ROAD ---TARR ROAD, PROCEED TO MUNSTER ROAD ?MUNSTER SHOPPING CENTRE, TURN RIGHT INTO IZINGOLWENI GRAVEL ROAD PASS JERICHO STORE PICK UP AND DROP OFF AT GATE STORE. THONGASI ROAD D1097, TURN RIGHT D0861- WOZA ROAD, PROCEED STRAIGHT ALONG WOZA ROADD, TURN LEFT TO PORT EDWARD TAXI RANK.

12.2 PORT EDWARD - XOLO/ GCILIMA ROUTE

> FROM PORT EDWARD / XOLO/ GCILIMA ROUTEPORT EDWARD TAXI RANK TOWARDS XOLO ROUTE TRIBAL AREA, PORT EDWARD/ IZINGOLWENI TARR ROAD, TURN RIGHT PENDUKA TOWARDS GCILIMA AND MARGATE TAXI RANK, PROCEED WITH GRAVEL ROAD --- PENDUKA MANZAMHLOPHE GRAVEL ROAD, PROCEED PASS JABULANI STORE D1095 GRAVEL XOLO SERVICE GRAVEL ROAD, PROCEED ALONG TOWARDS GCILIMA, KWA MKHIZE STORE? DROP OFF AND PICK UP, TURN LEFT TO D1092 NKOTHANENI, TURN AROUND AT NKOTHANENI/THUTHUKA TAXI RANK, TURN RIGHT OKHUSHWINI GRAVEL ROAD, THOKOTHE ROAD SERVICE DELIHLAZO TAXI RANK, TURN AROUND SAME BACK.

12.3 PORT EDWARD TO PORT SHEPSTONE

> FROM PORT EDWARD TAXI RANK TURN RIGHT TO THE ROBOT, AT THE ROBOT TURN LEFT TO R61 AND PROCEED WITH R61 TOWARDS MUNSTER PICK UP AND DROP OFF AT MUNSTER. PROCEED TO TRAFALGAR PICK UP AND DROP OFF AND PROCEED TOWARDS SAN LAMEER PICK UP AND DROP OFF MARINA BEACH PROCEED TOWARDS SOUTHBROOM BUS STOP PICK UP AND DROP. PROCEED STRAIGHT WITH R61, TURN LEFT TO ALFORD ROAD AND TURN RIGHT WITH ALFORD TO R620, PROCEED WITH R620 MARINE DRIVE TO MANABA PICK UP AND DROP OFF AT MANABA BUS STOP PROCEED WITH MARINE DRIVE UVONGO PICK UP AND DROP OFF UVONGO BUS STOP, PROCEED TO ST MICHAELS PICK UP AND DROP OFF AT ST MICHAELS, PROCEED TO SHELLY BEACH STOP AT ABRI SPIES PICK UP AND DROP OFF, PROCEED WITH MARINE DRIVE TOWARDS MC DONALDS FARM STOP AND DROP OFF PORT SHEPSTONE TECHNIKON PROCEED WITH R61TURN RIGHT AT QUARRY ROAD INTERSECTION TURN LEFT IN BAZLEY ROAD TURN LEFT INTO CORNNER ROAD TURN RIGHT IN MC ARTHUR STREET TURN RIGHT IN DENNIS SHEPSTONE TURN LEFT IN RYDER STREET ACROSS NELSON MANDELA INTO PORT SHEPSTONE TAXI RANK SAME ROUTE BACK TO PORT EDWARD. (CHANGE OF STARTING POINT) AS PER THE DECISION OF THE BOARD.

12.4 MVUTSHINI TO MARGATE.

> FROM MVUTSHINI STAR POINTS TAXI RANK, PROCEED WITH GRAVEL ROAD TO MANKUNTSHANE PICK UP AT MBHELE BUS STOP, TURN RIGHT TO D1091 AT BANGUNI STORE PICK UP BANGUNI STORE, PROCEED THEN TURN LEFT INTO GRAVEL ROAD OATLANDS TOWARDS GAMALAKHE, TURN RIGHT INTO FASCADALE ROAD TO RAMSGATE PICK UP AND DROP OFF RAMSGATE TURN LEFT WITH R620 TO MARGATE-PROCEED WITH MARINE DRIVE TURN RIGHT TO MARGATE TAXI RANK, SAME ROUTE BACK TO MVUTSHINI.



LGKZNG48-2019-MAR

**REGION: ALL** 

## **12.5** 8.GCILIMA ROUTE TO MARGATE.

FROM GCILIMA TAXI RANK, GCILIMA ROAD, MARGATE SERVICE TURN LEFT NKAMPINI MBAMBI HIGH SCHOOL PICK UP AND DROP OFF, MQADI STOPPING ZONE TURN RIGHT D203 BHOKODISA, STOP AT MHLABULUNGILE SCHOOL, THANDOKUHLE / SHAKA STORE DROP OFF AND PICK UP, PROCEED ALONG D203, TURN LEFT AT R61 TOWARDS MARGATE, TURN LEFT AT RAMSGATE TURN OFF, TURN LEFT IN MARINE DRIVE, TURN RIGHT INTO EMOYENI TAXI RANK, AND RETURN OPPOSITE ROUTE BACK.

12.6 LAMONT ROUTE- MARGATE .

FROM MANKUNTSHANE RANK, TURN RIGHT GRAVEL ROAD D1091, STOP MLONDE HIGH SCHOOL, PROCEED ALONG D1091 GRAVEL ROAD, DLAMINI STOP PICK UP AND DROP OFF, MTHOMBOTHI SCHOOL STOPPING ZONE, PROCEED ALONG TO LUDIMALA CLINIC --- PICK UP AND DROP OFF ZONE, LAMONT BIG STOP? DROP OFF AND PICK UP? DIP TANK, TURN OFF TO SERVICE ROAD NGWEMABALA, TURN TOWARDS SUNDUZA TAXI RANK. USE THE SAME ROUTE BACK TO MARGATE TAXI RANK AND RETURN.

**12.7** PORT EDWARD TO MARGATE.

FROM PORT EDWARD TAXI RANK TURN RIGHT TO THE ROBOT, AT THE ROBOT TURN LEFT TO R61 AND PROCEED WITH R61 TOWARDS MUNSTER PICK UP AND DROP OFF AT MUNSTER, PROCEED TO TRAFALGAR PICK UP AND DROP OFF AND PROCEED TOWARDS SAN LAMEER PICK UP AND DROP OFF MARINA BEACH PROCEED TOWARDS SOUTHBROOM BUS STOP PICK UP AND DROP OFF, PROCEED STRAIGHT WITH R61, TURN LEFT TO ALFORD ROAD AND TURN RIGHT WITH ALFORD TO R620, PROCEED WITH R620 TO EMOYENI TAXI RANK, SAME ROUTE BACK TO THE RANK.

12.8 GCILIMA TO MARGATE GCILIMA TAXI RANK.

FROM GCILIMA R-D MARGATE, SERVICE TURN LEFT NKAMPINI-MBAMBI HIGH SCHOOL PICK UP DROP OFF MQADI STOPPING ZONE, TURN RIGHT D203- BHOKODISA, STOP AT MHLABULUNGILE SCHOOL, THANDOKUHLE STORE/SHAKA STORE DROP OFF AND PICK UP, PROCEED ALONG D203, TURN LEFT R61 TOWARDS MARGATE, TURN LEFT AT RAMSGATE TURN OFF, TURN RIGHT AT ALFORD AVENUE, TURN LEFT IN MARINE DRIVE, TURN INTO EMOYENI TAXI RANK, RETURN SAME BACK TO GCILIMA.

12.9 PORT EDWARD / BRAEMAR/IZINGOLWENI/ MARGATE ROUTE

STARTING POINT – BREAMER ROAD, IZINGOLWENI, PORT EDWARD TURN LEFT INTO BREAMER ROAD. PROCEED ALONG BREAMER ROAD TOWARDS IZINGOLWENI, TURN RIGHT- GRAVEL ROAD BREAMER /NZIMAKWE ROAD, ENKONENI STORE- DROP OFF AND PICK UP, PROCEED ALONG GRAVEL ROAD – ENKONENI TOWARDS NZIMAKWE, PROCEED ALONG, PASS ENTABENI SCHOOL, PROCEED SOMPISI STORE, TURN LEFT D861 TO WOZA, PROCEED TO BHAMBULA TAXI RANK, THONGASI ROAD TOWARDS PORT EDWARD, PROCEED PASS THONGASI SCHOOL, THONGASI TAXI RANK, BALULA ROAD, TURN RIGHT TOWARDS PORT EDWARD TAXI RANK, SAME ROUTINE BACK.



LGKZNG48-2019-MAR

**REGION: ALL** 

1) **Application Number: APP0109455** 

3) **Applicant:** □ SEHLASENYUKA INVESTMENTS

ID NO. 2018/597062/07

**Association: LAMONTVILLE TAXI OWNERS** 

ASSOCIATION

5) Existing Licence Holder: TEMBA KHOMO

ID NO. 6704085426089

7) Type of application: NORMAL TRANSFER

9) Vehicle Type: MINIBUS

11) Region: NINGIZMU 2

2) Gazette Number: LGKZNG48-2019-MAR

4) **Applicant Address:** 20 PIGEON DRIVE YELLOWOOD PARK

DURBAN **KWA-ZULU NATAL** 

4004

6) **Existing Licence Holder Address:** 

4825 ZKHUNGWENI PLACE LAMONTVILLE

4027

**Operating Licence Number:** 8)

LGKZN1203000139

10) 1 X 9 (SEATED) + 0 (STANDING)

#### 12.1 LAMONTVILLE TO DURBAN

1.JOIN LUSHEZI ROAD, TURN LEFT HADEBE STREET MBHELE STREET. JOIN MHLONGO ROAD, TURN LEFTHULL ROAD, RIGHT KAULA ROAD, LEFT TO KULU STREET, GWALA STREET, RIGHT INTO HULL ROAD, INTO PENDLEBURY ROAD, INTO HIMALAYAS ROAD, TURN LEFT INTO THE ON-RAMP TO INKOSI ALBERT LUTHULI FREEWAY (M4), LEFT INTO MOORE ROAD OFF-RAMP, ALONG MOORE ROAD, RIGHT INTO WARWICK AVENUE AND PROCEED TURNING RIGHT INTO TOMATO HALL TAXI RANK IN WARWICK AVENUE.

2 SAME AS ABOVE, WARWICK AVENUE, RIGHT INTO ALICE STREET, RIGHT INTO SOLDIERS WAY AND PROCEED TO SOLDIERS WAY TAXI RANK. ALTERNATIVE (1) (M4), RIGHT INTO WEST STREET, RIGHT INTO POINT ROAD, RIGHT INTO BAYTERRACE, RIGHT INTO SHEPSTONE STREET, LEFT INTO PINE STREET, RIGHT INTO FIELD STREET AND PROCEED TO SOLDIERS WAY TAXI RANK. ALONG PINE STREET, RIGHT INTO RUSSELL STREET, LEFT INTO LEOPOLD STREET, LEFT INTO MARKET ROAD, RIGHT INTO A SERVICE ROAD BEHIND ENGLISH MARKET AND PROCEED TO TOMATO HALL TAXI RANK IN WARWICK AVENUE. RESTRICTION: NO PICKING UP OF PASSENGERS ALONG WEST STREET.

3. SWINTON ROAD (S.J. SMITH HOSTEL) TO DURBAN FROM SWINTON ROAD RANK EITHER ACROSS TO LEICESTER ROAD, RIGHT GRIMSBY ROAD TO JOIN SOUTH COAST ROAD, OR RIGHT PENDLEBURY ROAD, LEFT TO SOUTH COAST ROAD, LEFT M7, RIGHT SARNIA ROAD, RIGHT UMBILO ROAD, RIGHT BEREA ROAD, LEFT WARWICK AVENUE, RIGHT ALICE STREET, RIGHT SOLDIERS WAY, TURN LEFT TO COMMERCIAL ROAD, RIGHT INTO WALNUT ROAD, RIGHT INTO PINE STREET, RIGHT INTO FIELD STREET, AND PROCEED TO SOLDIERS WAY TAXI RANK OR TOMATO HALL TAXI RANK USING ALTERNATIVE ROUTE (1) ABOVE. RETURN JOURNEY. DURBAN TO LAMONTVILLE TOMATO HALL TAXI RANK (WARWICK AVENUE) WEST STREET, RIGHT INTO WILLIAMS ROAD, LEFT INTO MOORE ROAD, INTO INKOSI ALBERT LUTHULU FREEWAY (M4), LEFT INTO HIMALAYAS ROAD, OFF-RAMP, RIGHT INTO HIMALAYAS ROAD, INTO PENDLEBURY ROAD, INTO HULL ROAD AND PROCEED TO LAMONTVILLE USING ROUTE (1) OR (4) IN REVERSE.

2)



**GAZETTE** 

LGKZNG48-2019-MAR

**REGION: ALL** 

1) Application Number: APP0109457

3) Applicant: BN MDLALOSE ID NO. 9207310375086 Association: NOT AVAILABLE

4) Applicant Address:

P.O BOX 2155 VRYHEID 3100

5) Existing Licence Holder: NOT APPLICABLE

**ID NO.** NOT APPLICABLE

6) Existing Licence Holder Address:

NOT APPLICABLE

7) Type of application: NEW OPERATING LICENCE

8) Operating Licence Number: NOTAVAILABLE

Gazette Number: LGKZNG48-2019-MAR

Vehicle Type: OTHER 10) 1 X 0 (SEATED)

11) Region: UTHUKELA

12.1 KWAGWEBU AREA TO MHLUNGWANE PRIMARY SCHOOL

KWAGWEBU AREA TURN LEFT AND TO MFULAMKHULU REA TO PICK UP FOUR CHILDREN AT KWABUTHELEZI HOME AND PROCEED TO KWAGWEBU AREA KWANDLELA HOME AND PICK UP 7 CHILDREN. TURN LEFT TO MGIDLA TO DROP OFF AND PROCEED TO P12/4 TO DROP OFF AGAIN AT MHLUNGWANE PRIMARY SCHOOL.

IN THE AFTERNOON USE THE SAME ROUTES AS ABOVE TO PICK UP FROM SCHOOL AND DROP OFF

HOME.



LGKZNG48-2019-MAR

**REGION: ALL** 

1) Application Number: APP0109460

3) Applicant: SR NDLOVU ID NO. 7603215295084

**Association: NOT AVAILABLE** 

5) Existing Licence Holder: NOT APPLICABLE

**ID NO. NOT APPLICABLE** 

2) Gazette Number: LGKZNG48-2019-MAR

4) Applicant Address: P.O BOX 2155 VRYHEID

3100

6) Existing Licence Holder Address:

NOT APPLICABLE

7) Type of application: NEW OPERATING LICENCE 8) Operating Licence Number: NOTAVAILABLE

9) Vehicle Type: OTHER 10) 1 X 0 (SEATED)

11) Region: UTHUKELA

12.1 KWAGEBU AREA TO SAKHESETHU PRIMARY SCHOOL AND LANGGEWATCHT COMBINED SCHOOL AND RETURN

KWAGWEBU AREA TURN LEFT TURN LEFT TO MFULAMKHULU AREA KWAMLAMBO PICK UP 4 CHILDREN AND THEN PROCEED TO KWAGWEBU AREA KWATHANGO AND PICK UP 3 CHILDREN AND THEN TURN LEFT TO SAKHESETHU PRIMARY SCHOOL TO DROP OFF AND PROCEED TO D304 TO DROP OFF AT LANGGEWATCHT COMBINED SCHOOL.

IN THE AFTERNOON USE THE SAME ROUTES AS ABOVE TO DROP OFF THE CHILDREN.

# **CONTINUES ON PAGE 130 - PART 2**



# KwaZulu-Natal Province KwaZulu-Natal Province Isifundazwe saKwaZulu-Natali

# Provincial Gazette • Provinsiale Koerant • Igazethi Yesifundazwe

(Registered at the post office as a newspaper) • (As 'n nuusblad by die poskantoor geregistreer) (Irejistiwee njengephephandaba eposihhovisi)

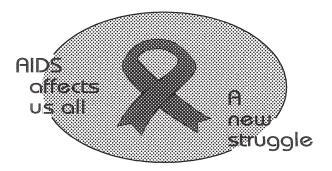
## **PIETERMARITZBURG**

Vol. 13

11 APRIL 2019 11 APRIL 2019 11 KUMBASA 2019 No. 2066

# Part 2 of 2

# We all have the power to prevent AIDS



Prevention is the cure

AIDS HEWUNE

0800 012 322

DEPARTMENT OF HEALTH

N.B. The Government Printing Works will not be held responsible for the quality of "Hard Copies" or "Electronic Files" submitted for publication purposes







LGKZNG48-2019-MAR

REGION: ALL

1) Application Number: APP0109462

3) Applicant: VD GWALA ID NO. 7311215406087

**Association: MPUMUZA TAXI ASSOCIATION** 

2) Gazette Number: LGKZNG48-2019-MAR

4) Applicant Address:

10086 KWAMPUMUZA LOCATION

**PIETERMARITZBURG** 

3201

5) Existing Licence Holder: NOT APPLICABLE

**ID NO.** NOT APPLICABLE

6) Existing Licence Holder Address: NOT APPLICABLE

7) Type of application: NEW OPERATING LICENCE

8) Operating Licence Number: LGKZN0403000976

9) Vehicle Type: MINIBUS TAXI

**10)** 1 X 9-16 (SEATED) + 0 (STANDING)

11) Region: UMGUNGUNDLOVU

12.1 MPUMUZA TO PIETERMARITZBURG

FROM LADUMA TERMINUS ON DISTRICT ROAD D1131 INTO CALUZA ROAD, LEFT INTO ROAD MR & INTO EDENDALE ROAD, RIGHT INTO LONGMARKET STREET, LEFT INTO RETIEF STREET RIGHT INTO PIETERMARITZ STREET TO SELGRO TERMINUS AT CORNER PIETERMARITZ STREET AND BOSHOFF STREET.

FROM SELGRO TERMINUS INTO PIETERMARITZ STREET LEFT TO TERMINUS AT CNR WEST AN PIETERMARITZ STREETS INTO WEST STREET, RIGHT INTO LOOP STREET LEFT INTO EDENDALE ROAD INTO MR7 ROAD RIGHT INTO CALUZA ROAD INTO DISTRICT ROAD D 1131 TO LADUMA TERMINUS.



LGKZNG48-2019-MAR

**REGION: ALL** 

## 12.2 MVUBUKAZI / PAYIPHINI TO PIETERMARITZBURG

INBOUND ROUTE.

FROM MVUBUKAZI / PAYIPHINI TERMINUS INTO DISTRICT ROAD D 1135 INTO MORCOM ROAD INTO LAFFAN ROAD LEFT INTO NEVILLE ROAD RIGHT INTO MAYOR'S WALK, INTO BERG STREET TO TERMINUS AT CNR OF RETIEF AND BERG STREETS.

OUTBOUND ROUTE.

FROM BERG STREET TERMINUS INTO RETIEF STREET INTO PIETERMARITZ STREET RIGHT INTO PINE STREET RIGHT INTO MAYOR'S WALK, LEFT INTO NEVILLE ROAD, RIGHT INTO LAFFAN ROAD INTO MORCOM ROAD INTO DISTRICT ROAD D 1135 TO TERMINUS AT MVUBUKAZI / PAYIPHINI.

2)

4)



**GAZETTE** 

LGKZNG48-2019-MAR

**REGION: ALL** 

1) Application Number: APP0109471

3) Applicant: TANSNAT COACHLINES (PTY) LTD

ID NO. 2001/011994/07

**Association: NOT AVAILABLE** 

5) Existing Licence Holder: NOT APPLICABLE

**ID NO.** NOT APPLICABLE

6) Existing Licence Holder Address:

NOT APPLICABLE

**Applicant Address:** 

**NEWCASTLE** 

2940

PRIVATE BAG X 6628

7) Type of application: RENEWAL AND COV AND

CONVERSION

9) Vehicle Type: BUS

11) Region: AMAJUBA

12.1 AS PER TANSNAT COACHLINE BUS ROUTES.

8) Operating Licence Number: 1300472

Gazette Number: LGKZNG48-2019-MAR

**10)** 1 X 80 (SEATED) + 25 (STANDING)



LGKZNG48-2019-MAR

**REGION: ALL** 

1) Application Number: APP0109480

3) Applicant: ☐ MENTOR SHPPING AGENCY PTY LTD

ID NO. 1976/000330/07

5)

**Association: NOT AVAILABLE** 

2) Gazette Number: LGKZNG48-2019-MAR

Applicant Address: 36 SILVERTON ROAD OFFICE

MUSGRAVE KWAZULU-NATAL

4001

Existing Licence Holder: NOT APPLICABLE

**ID NO.** NOT APPLICABLE

6) Existing Licence Holder Address:

NOT APPLICABLE

7) Type of application: NEW OPERATING LICENCE

8) Operating Licence Number: NOTAVAILABLE

9) Vehicle Type: OTHER

**10)** 1 X 0 (SEATED)

11) Region: DURBAN CENTRAL

12.1 36 SILVERTON ROAD TO KZN CHARTER SERVICE

CHARTER SERVICE AND THEIR PERSONAL EFFECTS. FROM 36 SILVERTON ROAD TO PRE -ARRANGED

4)

PICK UP POINTS WITHIN THE PROVINCE OF KWAZULU-NATAL



LGKZNG48-2019-MAR

**REGION: ALL** 

1) Application Number: APP0109481

3) Applicant: ☐ MENTOR SHPPING AGENCY PTY LTD

**ID NO.** 1976/000330/07

Association: NOT AVAILABLE

2) Gazette Number: LGKZNG48-2019-MAR4) Applicant Address:

36 SILVERTON ROAD OFFICE

MUSGRAVE KWAZULU-NATAL

4001

5) Existing Licence Holder: NOT APPLICABLE

**ID NO.** NOT APPLICABLE

6) Existing Licence Holder Address:

NOT APPLICABLE

7) Type of application: NEW OPERATING LICENCE

8) Operating Licence Number: NOTAVAILABLE

**10)** 1 X 0 (SEATED)

9) Vehicle Type: OTHER11) Region: DURBAN CENTRAL

12.1 36 SILVERTON ROAD TO KZN CHARTER SERVICE

CHARTER SERVICE AND THEIR PERSONAL EFFECTS. FROM 36 SILVERTON ROAD TO PRE -ARRANGED

PICK UP POINTS WITHIN THE PROVINCE OF KWAZULU-NATAL

2)

8)



# **GAZETTE**

LGKZNG48-2019-MAR

**REGION: ALL** 

Gazette Number: LGKZNG48-2019-MAR

1) Application Number: APP0109482

Applicant: NONHLAHLA HEZEKIA NDLOVU

ID NO. 5605095587086

**Association:** NQUTHU DISTRICT PIONEERS TAXI

ASSOC.

3)

9)

4) Applicant Address:

P O BOX 436 NQUTHU

KWAZULU-NATAL

3135

5) Existing Licence Holder: NOT APPLICABLE

**ID NO. NOT APPLICABLE** 

Vehicle Type: MINIBUS

6) Existing Licence Holder Address:

NOT APPLICABLE

7) Type of application: NEW OPERATING LICENCE

**Operating Licence Number:** LGKZN0203000007

**10)** 1 X 15 (SEATED) + 0 (STANDING)

11) Region: UMZINYATHI

12.1 NQUTU TO DURBAN UNIVERSITY

FROM NQUTHU TAXI RANK INTO AND ALONG R68 TO BABANANGO, RIGHT INTO R34,PASSING THROUGH MELMOTH, RIGHT INTO R66 PASSING THROUGH ESHOWE, PROCEED ALONG R66,RIGHT INTO R102 TO NGINGINDLOVU AND PROCEED TO STANGER ALONG R102,PASSING THROUGH STANGER AND TO N2,RIGHT INTO R1020/N2 AND PROCEED DIRECT TO DURBAN INTO R102 INTO UMNGENI ROAD (R102) SETTING DOWN AT DURBAN STATION AND PROCEED ALONG UMNGENI ROAD INTO SOLDIERS WAY, RIGHT INTO LEOPOLD STREET, LEFT INTO MARKET STREET,RIGHT INTO SMITH STREET,RIGHT INTO WARWICK AVENUE, INTO UNIVERSITY AVENUE TAXI RANK AND RETURN ALONG WARWICK AVENUE, RIGHT INTO ALICE STREET, LEFT INTO ALBERT STREET,RIGHT INTO UMNGENI ROAD AND RETURN TO NQUTHU ALONG THE FORWARD ROUTE IN REVERSE.

12.2 NQUTU TO NEWCASTLE

FROM NQUTHU TAXI RANK INTO AND ALONG INTO AND ALONG P54 TO BLOOD RIVER,INTO R34(P41),INTO R37,LEFT INTO N11 AND PROCEED TO NEWCASTLE,INTO ALLEN STREET AT THE LAST ROBOT TURN LEFT AND RIGHT TO NEWCASTLE TAXI RANK RETURN TO NQUTHU ALONG THE FORWARD ROUTE IN REVERSE.

12.3 NQUTHU TO EMONDLO

FROM NQUTHU TO EMONDLO TAXI RANK ALONG P54,TURN OFF AT MASONDO CROSSING WHICH BECOMES R9 PICKING UP AND DROPPING OFF EN ROUTE AND RETURN ALONG THE FORWARD ROUTE IN REVERSE.

12.4 NOUTHU TO VRYHEID

FROM NQUTHU INTO AND ALONG P54, TURN OFF AT MASONDO CROSSING WHICH BECOMES R9, PROCEED ALONG MONDLO/GOBINSIMBI WHICH BECOMES R14 AND PROCEED TO JUNCTION OF VRYHEID AND MELMOTH ROADS WHICH BECOMES R43 AND PROCEED TO UTRECHT STREET IN VRYHEID.AT THE FIRST ROBOT, TURN RIGHT AND SHORT LEFT VRYHEID TAXI RANK AND RETURN ALONG THE FORWARD ROUTE IN REVERSE.

12.5 NQUTHU TO NKANDLA

FROM NQUTHU TAXI RANK INTO AND ALONG R68 TO FORT LOUIS, INTO AND ALONG P50-3 STRAIGHT TO NKANDLA TAXI RANK AND RETURN ALONG THE FORWARD ROUTE IN REVERSE.

12.6 NQUTU TO EMPANGENI

FROM NQUTHU TAXI RANK ALONG THE SAME ROUTE AS IN 3ABOVE, UP TO NKWALINI ALONG R66 AT KWALINI TURN LEFT INTO AND ALONG R34, WHICH BECOMES MAIN ROAD AND PROCEED DIRECT TO EMPANGENI TAXI RANK AND RETURN THE FORWARD ROUTE IN REVERSE.

12.7 NQUTU TO NONDWENI

FROM NQUTHU TAXI RANK TO NONDWENI TAXI RANK ALONG MAIN ROAD (P36-2 AND RETURN ALONG THE FORWARD ROUTE IN REVERSE.(PICKING UP AND SETTING DOWN PASSENGERS EN ROUTE.



LGKZNG48-2019-

**REGION: ALL** 

1) Application Number: APP0109485

3) Applicant: NOMPUMELELO MOTSIMA ID NO. 6309050486082

Association: NQUTHU DISTRICT PIONEERS TAXI

Type of application: DECEASED TRANSFER

ASSOC.

7)

5) Existing Licence Holder: S MOTSIMA

ID NO. 5408255755084

2) Gazette Number: LGKZNG48-2019-MAR

4) Applicant Address: P.O BOX 1596 NQUTHU 3135

6) Existing Licence Holder Address:

P O BOX 1755 NQUTHU KWAZULU-NATAL 3135

8) Operating Licence Number:

LGKZN0203000514

**10)** 1 X 15 (SEATED) + 0 (STANDING)

11) Region: UMZINYATHI

Vehicle Type: MINIBUS

12.1 NQUTU TO DURBAN UNIVERSITY

FROM NQUTHU TAXI RANK INTO AND ALONG R68 TO BABANANGO, RIGHT INTO R34,PASSING THROUGH MELMOTH, RIGHT INTO R66 PASSING THROUGH ESHOWE, PROCEED ALONG R66,RIGHT INTO R102 TO NGINGINDLOVU AND PROCEED TO STANGER ALONG R102,PASSING THROUGH STANGER AND TO N2,RIGHT INTO R1020/N2 AND PROCEED DIRECT TO DURBAN INTO R102 INTO UMNGENI ROAD (R102) SETTING DOWN AT DURBAN STATION AND PROCEED ALONG UMNGENI ROAD INTO SOLDIERS WAY, RIGHT INTO LEOPOLD STREET, LEFT INTO MARKET STREET,RIGHT INTO SMITH STREET,RIGHT INTO WARWICK AVENUE, INTO UNIVERSITY AVENUE TAXI RANK AND RETURN ALONG WARWICK AVENUE, RIGHT INTO ALICE STREET, LEFT INTO ALBERT STREET,RIGHT INTO UMNGENI ROAD AND RETURN TO NQUTHU ALONG THE FORWARD ROUTE IN REVERSE.

12.2 NQUTHU TO EMONDLO

FROM NQUTHU TO EMONDLO TAXI RANK ALONG P54,TURN OFF AT MASONDO CROSSING WHICH BECOMES R9 PICKING UP AND DROPPING OFF EN ROUTE AND RETURN ALONG THE FORWARD ROUTE IN REVERSE.

12.3 NQUTU TO JOHANNESBURG

FROM NQUTHU TAXI RANK R66 PROCEED TO MNYANDU CROSSING TURN LEFT TO R33/R68 BYPASS DUNDEE ALONG VICTORIA STREET, INTO KAREL LANDMAN, JOINING R68, RIGHT INTO AND LONG N11, BY PASS NEWCASTLE AND PROCEEDING THROUGH VOLKRUST ALONG JOUBERT STREET INTO DAN PIENAAR STREET (R543) INTO AND ALONG R23 TO STANDERTON, PASSING THROUGH STANDERTON, ALONG BOTHA STREET, LOMBARD STREET, KROG STREET INTO R23 BY PASSING GREYLINGSTAD AND BALFOUR TOWARDS HEIDELBERG, TURN RIGHT INTO N3, PROCEED DIRECT INTO VOSLOORUS TAXI RANK AND PROCEED INTO AND ALONG N17 TO GERMISTON TAXI RANK, OFF LOADING ONLY AND PROCEED DIRECT TO M2 INTO AND ALONG N12, PEASE ROAD INTO BARA CITY TAXI RANK AND RETURN INTO NQUTHU ALONG THE FORWARD ROUTE IN REVERSE.

12.4 NQUTU TO EMPANGENI

FROM NQUTHU TAXI RANK ALONG THE SAME ROUTE AS IN 3ABOVE, UP TO NKWALINI ALONG R66 AT KWALINI TURN LEFT INTO AND ALONG R34, WHICH BECOMES MAIN ROAD AND PROCEED DIRECT TO EMPANGENI TAXI RANK AND RETURN THE FORWARD ROUTE IN REVERSE.

12.5 NQUTU TO QHUDENI

FROM NQUTHU TAXI RANK INTO AND ALONG R68 AND AND TURN RIGHT INTO P16/3 TO P32 KWABALOYI QHUDENI AND RETURN TO NQUTHU WITH ALONG THE FOWARD ROUTE IN REVERSE.

12.6 NCEPHENI TO NQUTU

FROM NCEPHENI SUB TAXI RANK INTO AND ALONG P58,TURN INTO R68 AND PROCEED TO NQUTHU TAXI RANK AND RETURN ALONG THE FORWARD ROUTE IN RESERVE.



LGKZNG48-2019-MAR

**REGION: ALL** 

1) Application Number: APP0109498

Applicant: H MIYA
 ID NO. 7212125987085

Association: PINETOWN TAXI OWNERS ASSOC.( HILL

STREET)

5) Existing Licence Holder: NOT APPLICABLE

**ID NO. NOT APPLICABLE** 

2) Gazette Number: LGKZNG48-2019-MAR

4) Applicant Address: 34 SAUTER DRIVE MARIANHILL PARK KWA-ZULU NATAL 3610

6) Existing Licence Holder Address:

NOT APPLICABLE

7) Type of application: NEW OPERATING LICENCE 8) Operating Licence Number: NOTAVAILABLE

b) Vehicle Type: MINIBUS 10) 1 X 13 (SEATED) + 0 (STANDING)

11) Region: DURBAN WEST

## 12.1 PINETOWN TO DURBAN

FROM LINK ROAD TAXI RANK IN PINETOWN, LEFT INTO FORD ROAD, INTO CHAPEL STREET, RIGHT INTO CROMPTON STREET, LEFT INTO UNDERWOOD ROAD ALONG BARTLETT ROAD, STAPPLETON ROAD, ENTABENI ROAD AND CARVELL ROAD TO MAIN ROAD (M5) AND PROCEED ALONG M5 WHICH BECOMES SARNIA ROAD INTO UMBILO (R102), RIGHT INTO BEREA ROAD, INTO LANCERS ROAD, LEFT INTO WARWICK AVENUE, RIGHT INTO ALICE STREET, RIGHT INTO SOLDIERS WAY, LEFT INTO COMMERCIAL ROAD. LEFT INTO ALIWAL STREET, LEFT INTO ORDNANCE ROAD, INTO LEOPOLD STREET, LEFT INTO MARKET ROAD AND PROCEED TO RANK 95 ON MARKET ROAD.

## RETURN.

1.1. FROM RANK 95 IN MARKET ROAD, LEFT INTO MOORE ROAD, RIGHT INTO (M4) SOUTHERN FREEWAY, TAKE OFF RAMP RIGHT INTO M7 (EDWIN SWALES DRIVE), RIGHT INTO SARNIA ROAD (M5) TO ROSSBURGH TAXI RANK 95 AND RETURN ALONG SARNIA ROAD (M5) WHICH BECOMES MAIN ROAD, UNDERWOOD ROAD, LEFT INTO OLD MAIN ROAD, LEFT INTO MOODIE STREET, RIGHT INTO HILL STREET, LEFT INTO LINK ROAD AND PROCEED TO THE LINK ROAD TAXI RANK IN PINETOWN.

## ALTERNATIVE.

1.2. FROM RANK 95 IN MARKET ROAD FOLLOW THE SAME ROUTE AS IN 1.1 UP TO THE INTERSECTION BETWEEN SARNIA AND STELLA ROAD THEN PROCEED LEFT INTO AND ALONG STELLA ROAD UNTIL ITS JUNCTION WITH SARNIA ROAD AND PROCEED TO LINK ROAD TAXI RANK AS IN 1.1.

## 12.2 PINETOWN TO DURBAN.

5.1. FROM HILL STREET TAXI RANK, INTO HILL STREET, INTO ANDERSON ROAD, LEFT INTO OLD MAIN ROAD (M31) AN PROCEED TO JOIN INTO M13 AND PROCEED TO JOIN N3 TO DURBAN. UPON ENTERING DURBAN PROCEED LEFT TO BRICK FIELD ROAD TO DROP OFF ONLY AND RETURN INTO N3 AND TURN LEFT OFF THE N3 AT TOLLGATE TO DROP OFF ONLY. RETURN ONTO N3 AND PROCEED TO OLD DUTCH ROAD, TURN RIGHT INTO MARKET ROAD AND PROCEED TO RANK 122 TO DROP OFF AND PICK UP PASSENGERS.

RETURN TO N3 AND PROCEED ALONG BEREA ROAD SOUTH TO JAN SMUTS HIGHWAY AND PROCEED ALONG M13 INTO OLD MAIN ROAD ( M31)AND TURN LEFT INTO ANDERSON STREET OR MOODIE STREET TO THE RANK IN HILL STREET.

## ALTERNATIVE 1.

5.2. FROM PINETOWN TAXI RANK, INTO HILL STREET, INTO ANDERSON ROAD, RIGHT INTO OLD MAIN ROAD (M31) AND PROCEED ALONG (M31 TO M13 BECOMING JAN SMUTS HIGHWAY, LEFT INTO BEREA ROAD NORTH AND PROCEED TO OLD DUTCH ROAD, RIGHT INTO MARKET ROAD TO RANK 122 AND RETURN ALONG THE SAME ROUTE IN REVERSE.



LGKZNG48-2019-MAR

**REGION: ALL** 

## 12.3 PINETOWN TO HAMMERSDALE

1.1. FROM PINETOWN HILL STREET TAXI RANK TURN RIGHT HILL STREET THEN JOINING ANDERSON ROAD - TURN LEFT AT THE ROBOT INTO OLD MAIN RD, RIGHT INTO M13 PROCEED TO KLOOF TAXI STOP-DROPPING -TO GILLITS TAXI STOP DROPPING AND PICKING UP PASSENGERS - TO EMBERTON TAXI STOP DROPPING AND PICKING UP PASSENGERS JOIN N3-TO CLIFFDALE TAXI STOP DROPPING AND PICKING UP PASSENGERS -ON THE N3 AT THE HAMMARSDALE INTERCHANGE TURN LEFT INTO P385 PASS WALLERS GARAGE TAXI STOP DROPPING AND PICKING UP PASSENGERS-HAMMARSDALE (WEBBER) TAXI STOP DROPPING AND PICKING UP PASSENGERS-CROSS THE BRIDGE TOWARDS MPUMALANGA T/SHIP TURN LEFT TO UNIT 6(H) TAXI STOP DROPPING AND PICKING UP PASSENGERS-TO UNIT 3 (C) TAXI STOP DROPPING AND PICKING UP PASSENGERS UNIT 4(D) TAXI STOP DROPPING AND PICKING UP PASSENGERS-TO PICKING UP PASSENGERS AND RETURN TO PINETOWN TAXI RANK ALONG THE SAME ROUTE.

NB : ROUTE TO BE OPERATED STRICTLY IN ACCORDANCE WITH AGREEMENT WITH MPUMALANGA TAXI ASSOCIATION – LIMITED TO 37 VEHICLES PER DAY.

1.2 PINETOWN TAXI RANK TO HAMMARSDALE INDUSTRIAL AREA.

FROM PINETOWN HILL STREET TAXI RANK, RIGHT HILL STREET THEN JOINING ANDERSON ROAD TURN LEFT INTO OLD MAIN RD PROCEED AND TURN RIGHT INTO M13 PASS KLOOF, DROOPING AND PICKING UP PASSENGERS, TO MAYTIME, DROPPING AND PICKING UP PASSENGERS, TO GILLITS DROPPING AND PICKING UP PASSENGERS, TO EMBERTON DROPPING AND PICKING UP PASSENGERS, TO POLO PONY DROPPING AND PICKING UP PASSENGERS, AND RETURN TO N3 AND PROCEED TO HAMMARSDALE INTERCHANGE, LEFT INTO P385 DROPPING AND PICKING UP PASSENGERS, TO WALLERS GARAGE, DROPPING AND PICKING UP PASSENGERS, TURN LEFT TOWARDS HAMMARSDALE INDUSTRIAL AREA, DROPPING AND PICKING UP PASSENGERS, TURN RIGHT TO HAMMARSDALE SHOPPING CENTRE DROPPING AND PICKING UP PASSENGERS, TURN RIGHT TO UMLABA VILLAGE, DROPPING AND PICKING UP PASSENGERS, RETURN BACK TO PINETOWN ALONG THE SAME ROUTE DROPPING AND PICKING UP PASSENGERS AND RETURN ALONG THE SAME ROUTE IN REVERSE.

NB : ROUTE TO BE OPERATED STRICTLY IN ACCORDANCE WITH AGREEMENT WITH MPUMALANGA TAXI ASSOCIATION – LIMITED TO 37 VEHICLES PER DAY.

**12.4** 4. PINETOWN TO SPRINGFIELD PARK.

FROM HILL STREET TAXI RANK INTO HILL STREET, INTO ANDERSON ROAD, RIGHT INTO OLD MAIN ROAD (M31) LEFT INTO ST. JOHNS AVENUE (M19), PROCEED ALONG M19 TO THE INTERSECTION WITH N2. TURNS LEFT SERVICE ROAD, RIGHT INANDA ROAD (M21) AND PROCEED TO SPRINGFIELD INDUSTRIAL PARK ALONG PALMFIELD ROAD (PICK UP AND DROP OFF) AND RETURN ALONG THE SAME ROUTE TO PINETOWN IN REVERSE.

NB: NO RANKING IS PERMITTED IN SPRINGFIELD AND PASSENGERS MAY ONLY BE PICKED UP AND OR SET AT DESIGNATED TAXI STOPS.

12.5 PINETOWN TO WESTWOOD MALL VIA WESTVILLE NORTH.

FROM PINETOWN HILL STREET NO 580 RIGHT INTO ANDERSON ROAD RIGHT INTO OLD MAIN ROAD, PROCEED TO COWIES HILL JOIN M13, PICK UP AND DROP OFF ALONG THE ROUTE E.G. WESTVILLE CENTRE AND RETURN LEFT INTO UNIVERSITY ROAD / ESSEX TERRANCE INTO WESTWOOD MALL RANK AND RETURN.

12.6 PINETOWN TO UNIVERSITY OF KWAZULU NATAL VIA WESTVILLE.

FROM HILL STREET TAXI RANK, RIGHT INTO ANDERSON, RIGHT INTO OLD MAIN ROAD, PROCEED TO COWIES HILL AND JOIN M13, DROP AND PICK UP PASSENGERS AT WESTVILLE CENTRE AND PROCEED STRAIGHT TO UNIVERSITY WESTVILLE CAMPUS AND RETURN USING THE SAME ROUTE. CONDITIONS NO DROPPING OR PICKING UP OF PASSENGERS OUTSIDE WESTWOOD MALL (UNIVERSITY ROAD/ESSEX TERRACE) ON RETURN TRIP.



LGKZNG48-2019-MAR

**REGION: ALL** 

## 12.7 PINETOWN TO PHOENIX

FROM PINETOWN HILL STREET TAXI RANK TURN RIGHT INTO HILL STREET, JOINING ANDERSON ROAD, RIGHT INTO OLD MAIN ROAD PICKING UP PASSENGERS, TURN LEFT AT ST. JOHNS AVENUE (M19), TURN LEFT INTO N2, INTO THE M41 OFF-RAMP INTO PHOENIX HIGHWAY AND PROCEED TO HILL STREET TAXI RANK IN REVERSE.

## 12.8 PINETOWN TO ISIPINGO

FROM PINETOWN HILL STREET TAXI RANK SAME AS UMLAZI NMR UP TO N2, LEFT EXIT 154 LEFT INTO GRIMSBY ROAD, PASS CLAIRWOOD HOSPITAL TAXI STOP, DROPPING PASSENGERS-TAKE RIGHT INTO M30/SOUTH COAST ROAD, LEFT INTO PRINCE MCWAYIZENI DRIVE, LEFT INTO OLD SOUTH COAST ROAD, LEFT INTO R102 DROPPING PASSENGERS, BECOMING JEFFELS ROAD, LEFT ALONG JEFFELS ROAD, RIGHT INTO OLD MAIN ROAD AND RANK AT THE INTERSECTION OF OLD MAIN ROAD AND PARDY ROAD. RETURN TRIP: RETURN TO M35/OLD MAIN ROAD, TURN RIGHT INTO R102 AND LEFT INTO N2 AND TAKE LEFT TO N3 TAKE LEFT INTO M13, TAKE LEFT EDEN ROAD, RIGHT M5/ STAPLETON ROAD, LEFT M31/OLD MAIN ROAD, TURN RIGHT INTO ESCOMBE ROAD, DROPPING PASSENGERS AT FRAME TAXI STOP, TURN LEFT TAKE SHEPSTONE ROAD, TURN RIGHT INTO CROMPTON STREET DROPPING PASSENGERS –TURN RIGHT INTO OLD MAIN ROAD, LEFT ANDERSON ROAD, LEFT STANFIELD LANE, RIGHT HILL STREET TAXI RANK.

## 12.9 PINETOWN TO WESTMEAD INDUSTRIAL AREA.

ROUTE 4: FROM PINETOWN HILL STREET TAXI RANK RIGHT TO ANDERSON ROAD LEFT TO OLD MAIN ROAD RIGHT TO GILLITS ROAD PROCEEDING AND SETTING DOWN PASSENGERS ON THE INDUSTRIES PROCEED TO MOTALA FARM WHICH IS SITUATED ALONG FACTORIES PICK UP AND SET DOWN PASSENGERS DOWN TO ALEXANDER ROAD TO EDGEWOOD COLLEGE RETURN TO OLD MAIN ROAD RIGHT TO ANDERSON ROAD LEFT TO STANFIELD LANE TO PINETOWN HILL STREET TAXI RANK.

## 12.10 PINETOWN TO WESTVILLE PRISON

FROM PINETOWN HILL STREET TAXI RANK RIGHT TO ANDERSON ROAD, LEFT TO OLD MAIN ROAD, RIGHT TO STAPLETON ROAD, LEFT TO M13, INTO N3, OFF RAMP TO AND TURN RIGHT TO SPINE ROAD, RIGHT TO ACCESS ROAD, TO WESTVILLE PRISON AND RETURN ON THE SAME ROUTE TO PINETOWN HILL STREET TAXI RANK.



LGKZNG48-2019-MAR

**REGION: ALL** 

1) Application Number: APP0109523

3) Applicant: SJ CELE ID NO. 7904205170083

Association: ZAMUKUTHULA TAXI ASSOCIATION

2) Gazette Number: LGKZNG48-2019-MAR4) Applicant Address:

Applicant Address: PO BOX 63230 PORT SHEPSTONE

4240

5) Existing Licence Holder: NOT APPLICABLE

**ID NO. NOT APPLICABLE** 

6) Existing Licence Holder Address:

NOT APPLICABLE

7) Type of application: NEW OPERATING LICENCE

8) Operating Licence Number: LKNKZN0131154

9) Vehicle Type: MINIBUS TAXI

**10)** 1 X 9-16 (SEATED) + 0 (STANDING)

11) Region: UGU-OGWINI

12.1 ASSISI TO PORT SHEPSTONE

FROM ASSISI TAXI RANK, TURN LEFT ONTO ST FAITHS ROAD PROCEED ALONG ST FAITHS ROAD TOWARDS PORT SHEPSTONE, TURN RIGHT ONTO BOSTON DRIFT ROAD CROSS UMZIMKHULU RIVER, TURN LEFT TO KOIN UMZIMKHULU SUGAR MILL ROAD TOWARDS PORT SHEPSTONE TAXI AN BACK.STOPPING POINTS:FROM ASSISI TAXI RANK MGOLOMI TURN LEFT ONTO ST FAITHS ROAD, PICKING UP AND DROPPING OF PASSENGERS IN THE FOLLOWING AREAS: ASSISI, MANGQUZUKA SCHOOL, KWAMAVUNGUZA, CHIEF ROAD, MPAKAMENI, KWA MCHUNU, VUSHABA, GREENSIDE ESILENGENI. MPONGWANE ZULU. STINI. SHESHISA. MAKHOWENI. TURN LEFT MASIDAWANE. LOUISIANA, THANELA, EBRIDGINI, ESIBHANANENI, EZIMBALINI, PORT SHEPSTONE, AN BACK.ALTERNATIVE: ASSISI TAXI RANK TO PORT SHEPSTONE VIA MARBURGFROM ASSISI TAXI RANK, TURN LEFT ONTO ST FAITHS ROAD PROCEED ALONG WITH ST FAITHS ROAD TOWARDS PORT SHEPSTONE, TUN RIGHT ONTO BOSTON DRIFT ACROSS UMZIMKHULU RIVER TURN RIGHT TO JOIN UMZIMKHULU SUGAR MILL ROAD TOWARDS MARBURG, TURN LEFT ONTO N2 MAIN HARING ROAD, PROCEED TOWARDS PORT SHEPSTONE, TURN LEFT PASS BYTE GARAGE, TAJ HOTEL, TURN LEFT ONTO PORT SHEPSTONE TAXI RANK AND BACK STOPPING POINTS: FROM ASSISI TAXI RANK MGOLOMI TURN LEFT ONTO ST FAITHS ROAD, PICKING UP AND DROPPING OF PASSENGERS IN THE FOLLOWING AREAS: ASSISI, MANGQUZUKA SCHOOL, KWAMAVUNGUZA, CHIEF ROAD, MPAKAMENI, KWA MCHUNU, VUSHABA, GREENSIDE ESILENGENI, MPONGWANE ZULU, STINI, SHESHISA, MAKHOWÉNI, TURN LEFT MASIDAWANE, LOUISIANA, THANELA, EBRIDGINI, EMSHININI, EMTHINI, PROTEA PARK, MARBURG (TAXI RANK), BYTE GARAGE, MBANGO VALLEY, TAJ HOTEL, PORT SHEPSTONE TAXI RANK AND BACK.



LGKZNG48-2019-MAR

**REGION: ALL** 

1) Application Number: APP0109529

Applicant: BR MKHIZE ID NO. 4803165657084

3)

Association: BAMBANANI TAXI ASSOCIATION(KZN)

2) Gazette Number: LGKZNG48-2019-MAR

4) Applicant Address: P O BOX 2362

MARGATE

4275

6) Existing Licence Holder Address:

NOT APPLICABLE

5) Existing Licence Holder: NOT APPLICABLE

**ID NO.** NOT APPLICABLE

7) Type of application: NEW OPERATING LICENCE 8) Operating Licence Number: LKNKZN0120293

9) Vehicle Type: MINIBUS 10) 1 X 15 (SEATED) + 0 (STANDING)

11) Region: UGU-OGWINI

12.1 PORT EDWARD / BRAEMAR/IZINGOLWENI/ MARGATE ROUTE

STARTING POINT – BREAMER ROAD, IZINGOLWENI, PORT EDWARD TURN LEFT INTO BREAMER ROAD. PROCEED ALONG BREAMER ROAD TOWARDS IZINGOLWENI, TURN RIGHT- GRAVEL ROAD BREAMER (NZIMAKWE ROAD, ENKONENI STORE- DROP OFF AND PICK UP, PROCEED ALONG GRAVEL ROAD – ENKONENI TOWARDS NZIMAKWE, PROCEED ALONG, PASS ENTABENI SCHOOL, PROCEED SOMPISI STORE, TURN LEFT D861 TO WOZA, PROCEED TO BHAMBULA TAXI RANK, THONGASI ROAD TOWARDS PORT EDWARD, PROCEED PASS THONGASI SCHOOL, THONGASI TAXI RANK, BALULA ROAD, TURN RIGHT TOWARDS PORT EDWARD TAXI RANK, SAME ROUTINE BACK.

12.2 PORT EDWARD TO WOZA / NZIMAKWE ROUTE.

FROM PORT EDWARD TAXI RANK TURN RIGHT INTO MAIN ROAD ROBOT, PROCEED R61 TOLL TOWARDS MARGATE, PROCEED R61 PALM BEACH, TURN LEFT TOWARDS IZINGOLWENI. NZIMAKWE ROAD ---TARR ROAD, PROCEED TO MUNSTER ROAD ?MUNSTER SHOPPING CENTRE, TURN RIGHT INTO IZINGOLWENI GRAVEL ROAD PASS JERICHO STORE PICK UP AND DROP OFF AT GATE STORE, THONGASI ROAD D1097, TURN RIGHT D0861- WOZA ROAD, PROCEED STRAIGHT ALONG WOZA ROADD, TURN LEFT TO PORT EDWARD TAXI RANK.

12.3 PORT EDWARD - XOLO/ GCILIMA ROUTE

FROM PORT EDWARD / XOLO/ GCILIMA ROUTEPORT EDWARD TAXI RANK TOWARDS XOLO ROUTE TRIBAL AREA, PORT EDWARD/ IZINGOLWENI TARR ROAD, TURN RIGHT PENDUKA TOWARDS GCILIMA AND MARGATE TAXI RANK, PROCEED WITH GRAVEL ROAD --- PENDUKA MANZAMHLOPHE GRAVEL ROAD, PROCEED PASS JABULANI STORE D1095 GRAVEL XOLO SERVICE GRAVEL ROAD, PROCEED ALONG TOWARDS GCILIMA, KWA MKHIZE STORE? DROP OFF AND PICK UP, TURN LEFT TO D1092 NKOTHANENI, TURN AROUND AT NKOTHANENI/THUTHUKA TAXI RANK, TURN RIGHT OKHUSHWINI GRAVEL ROAD, THOKOTHE ROAD SERVICE DELIHLAZO TAXI RANK, TURN AROUND SAME BACK.

12.4 PORT EDWARD TO PORT SHEPSTONE

FROM PORT EDWARD TAXI RANK TURN RIGHT TO THE ROBOT, AT THE ROBOT TURN LEFT TO R61 AND PROCEED WITH R61 TOWARDS MUNSTER PICK UP AND DROP OFF AT MUNSTER, PROCEED TO TRAFALGAR PICK UP AND DROP OFF AND PROCEED TOWARDS SAN LAMEER PICK UP AND DROP OFF MARINA BEACH PROCEED TOWARDS SOUTHBROOM BUS STOP PICK UP AND DROP. PROCEED STRAIGHT WITH R61, TURN LEFT TO ALFORD ROAD AND TURN RIGHT WITH ALFORD TO R620, PROCEED WITH R620 MARINE DRIVE TO MANABA PICK UP AND DROP OFF AT MANABA BUS STOP, PROCEED WITH MARINE DRIVE UVONGO PICK UP AND DROP OFF UVONGO BUS STOP, PROCEED TO ST MICHAELS PICK UP AND DROP OFF AT ST MICHAELS, PROCEED TO SHELLY BEACH STOP AT ABRI SPIES PICK UP AND DROP OFF, PROCEED WITH MARINE DRIVE TOWARDS MC DONALDS FARM STOP AND DROP OFF PORT SHEPSTONE TECHNIKON PROCEED WITH R61TURN RIGHT AT QUARRY ROAD INTERSECTION TURN LEFT IN BAZLEY ROAD TURN LEFT INTO CORNNER ROAD TURN RIGHT IN MC ARTHUR STREET TURN RIGHT IN DENNIS SHEPSTONE TURN LEFT IN RYDER STREET ACROSS NELSON MANDELA INTO PORT SHEPSTONE TAXI RANK SAME ROUTE BACK TO PORT EDWARD. (CHANGE OF STARTING POINT) AS PER THE DECISION OF THE BOARD.



LGKZNG48-2019-MAR

**REGION: ALL** 

## **12.5** PORT EDWARD TO MARGATE.

FROM PORT EDWARD TAXI RANK TURN RIGHT TO THE ROBOT, AT THE ROBOT TURN LEFT TO R61 AND PROCEED WITH R61 TOWARDS MUNSTER PICK UP AND DROP OFF AT MUNSTER, PROCEED TO TRAFALGAR PICK UP AND DROP OFF AND PROCEED TOWARDS SAN LAMEER PICK UP AND DROP OFF MARINA BEACH PROCEED TOWARDS SOUTHBROOM BUS STOP PICK UP AND DROP OFF, PROCEED STRAIGHT WITH R61, TURN LEFT TO ALFORD ROAD AND TURN RIGHT WITH ALFORD TO R620, PROCEED WITH R620 TO EMOYENI TAXI RANK, SAME ROUTE BACK TO THE RANK.

12.6 GCILIMA TO MARGATE GCILIMA TAXI RANK.

FROM GCILIMA R-D MARGATE, SERVICE TURN LEFT NKAMPINI-MBAMBI HIGH SCHOOL PICK UP DROP OFF MQADI STOPPING ZONE, TURN RIGHT D203- BHOKODISA, STOP AT MHLABULUNGILE SCHOOL, THANDOKUHLE STORE/SHAKA STORE DROP OFF AND PICK UP, PROCEED ALONG D203, TURN LEFT R61 TOWARDS MARGATE, TURN LEFT AT RAMSGATE TURN OFF, TURN RIGHT AT ALFORD AVENUE, TURN LEFT IN MARINE DRIVE, TURN INTO EMOYENI TAXI RANK, RETURN SAME BACK TO GCILIMA.

**12.7** MYUTSHINI TO MARGATE.

FROM MVUTSHINI STAR POINTS TAXI RANK, PROCEED WITH GRAVEL ROAD TO MANKUNTSHANE PICK UP AT MBHELE BUS STOP, TURN RIGHT TO D1091 AT BANGUNI STORE PICK UP BANGUNI STORE, PROCEED THEN TURN LEFT INTO GRAVEL ROAD OATLANDS TOWARDS GAMALAKHE, TURN RIGHT INTO FASCADALE ROAD TO RAMSGATE PICK UP AND DROP OFF RAMSGATE TURN LEFT WITH R620 TO MARGATE-PROCEED WITH MARINE DRIVE TURN RIGHT TO MARGATE TAXI RANK, SAME ROUTE BACK TO MVUTSHINI.

**12.8** 8.GCILIMA ROUTE TO MARGATE.

FROM GCILIMA TAXI RANK, GCILIMA ROAD, MARGATE SERVICE TURN LEFT NKAMPINI MBAMBI HIGH SCHOOL PICK UP AND DROP OFF, MQADI STOPPING ZONE TURN RIGHT D203 BHOKODISA, STOP AT MHLABULUNGILE SCHOOL, THANDOKUHLE / SHAKA STORE DROP OFF AND PICK UP, PROCEED ALONG D203, TURN LEFT AT R61 TOWARDS MARGATE, TURN LEFT AT RAMSGATE TURN OFF, TURN LEFT IN MARINE DRIVE, TURN RIGHT INTO EMOYENI TAXI RANK, AND RETURN OPPOSITE ROUTE BACK.

12.9 .LAMONT ROUTE- MARGATE .

FROM MANKUNTSHANE RANK, TURN RIGHT GRAVEL ROAD D1091, STOP MLONDE HIGH SCHOOL, PROCEED ALONG D1091 GRAVEL ROAD, DLAMINI STOP PICK UP AND DROP OFF, MTHOMBOTHI SCHOOL STOPPING ZONE, PROCEED ALONG TO LUDIMALA CLINIC --- PICK UP AND DROP OFF ZONE, LAMONT BIG STOP? DROP OFF AND PICK UP? DIP TANK, TURN OFF TO SERVICE ROAD NGWEMABALA, TURN TOWARDS SUNDUZA TAXI RANK. USE THE SAME ROUTE BACK TO MARGATE TAXI RANK AND RETURN.



LGKZNG48-2019-MAR

**REGION: ALL** 

1) **Application Number: APP0109531** 

3) Applicant: SJ MTHEMBU ID NO. 5201085277084

**Association: GRANGE AND WESTGATE TAXI** 

ASSOCIATION

2) Gazette Number: LGKZNG48-2019-MAR 4)

**Applicant Address:** P O BOX 15001 **FRANCE** 

> **PIETERMARITZBURG** KWAZULU NATAL

3201

5) Existing Licence Holder: NOT APPLICABLE

**ID NO. NOT APPLICABLE** 

6) **Existing Licence Holder Address:** 

NOT APPLICABLE

7) Type of application: NEW OPERATING LICENCE

**Operating Licence Number:** 8)

LGKZN0403000112

9) Vehicle Type: MINIBUS TAXI 10) 1 X 9-16 (SEATED) + 0 (STANDING)

11) Region: UMGUNGUNDLOVU

GRANGE / WESTGATE TO CITY TERMINAL - PMB 12.1

> FROM GRANGE TERMINUS OFF WHITE AND TURNBULL ROAD INTO WHITE ROAD, RIGHT INTO JORDAN ROAD, RIGHT INTO CORBETT, LEFT INTO JEFFRIES ROAD, LEFT INTO WHITE ROAD, RIGHT INTO TRELAWNEY ROAD, LEFT INTO RICHMOND ROAD, INTO ALEXANDRA ROAD, LEFT INTO COLLEGE ROAD, INTO WEST STREET, RIGHT INTO LONGMARKET STREET, LEFT INTO RETIEF STREET, LEFT INTO CHURCH STREET, LEFT INTO OLD MARKET STREET TO CITY TERMINUS.

FROM CITY TERMINUS INTO CEMMERICIAL ROAD, RIGHT INTO LOOP STREET, LEFT INTO WEST STREET, INTO COLLEGE, RIGHT INTO ALEXANDRA ROAD, INTO RICHMOND ROAD, RIGHT INTO TRELAWNEY ROAD, RIGHT INTO WHITE ROAD TO GRANGE TERMINUS.

12.2 GRANGE TERMINUS TO CITY TERMINUS (PMB) VIA CAMPS DRIFT

> FROM GRANGE TERMINUS AT WHITE ROAD / TURNBULL ROAD, INTO WHITE ROAD, LEFT INTO HARTFORD ROAD, RIGHT INTO SLANGSPRUIT ROAD, INTO PENTRITCH ROAD, LEFT INTO CAMPS DRIFT ROAD, LEFT INTO BARNSLEY RETURN TO CAMPS DRIFT, RIGHT INTO EDENDALE ROAD, RIGHT INTO LONGMARKET STREET, LEFT TO RETIEF STREET, LEFT INTO PIETERMARITZ STREET, LEFT INTO BOSHOFF STREET, RIGHT INTO CHURCH STREET, LEFT INTO OLD MARKET ROAD TO CITY TERMINUS.

FROM CITY TERMINUS INTO COMMERCIAL ROAD, RIGHT INTO LOOP STREET, LEFT INTO EDENDALE, LEFT INTO CAMPS DRIFT ROAD, RIGHT INTO BARNSLEY ROAD, RETURN TO CAMPS DRIFT ROAD, RIGHT INTO PENTRITCH ROAD INTO SLANGSPRUIT, LEFT INTO HARTFORD, RIGHT INTO WHITE ROAD TO TERMINUS AT WHITE / TURNBULL ROAD.

TO WHITE ROAD, LEFT INTO HARTFORD ROAD, RIGHT INTO SLANGSPRUIT ROAD, INTO PENTRITCH ROAD, LEFT INTO CAMPS DRIFT ROAD, LEFT INTO BARNSLEY RETURN TO CAMPS DRIFT, RIGHT INTO EDENDALE ROAD, RIGHT INTO LONGMARKET STREET, LEFT TO RITIEF STREET, LEFT INTO PIETERMARITZ STREET, LEFT INTO BOSHOFF STREET, RIGHT INTO CHURCH STREET, LEFT INTO OLD MARKET ROAD TO CITY TERMINUS.

FROM CITY TERMINUS INTO COMMERCIAL ROAD, RIGHT INTO LOOP STREET, LEFT INTO EDENDALE, LEFT INTO CAMPS DRIFT ROAD, RIGHT INTO BARNSLEY ROAD, RETURN TO CAMPS DRIFT ROAD, RIGHT INTO PENTRITCH ROAD INTO SLANGSPRUIT, LEFT INTO HARTFORD, RIGHT INTO WHITE ROAD TO TERMINUS AT WHITE / TURNBULL ROAD.

12.3 NAPIERVILLE TO CITY TERMINUS PMB (VIA EDENDALE ROAD)

> FROM TERMINUS AT NEW PRISON PMB INTO EUGENE MARAIS ROAD, LEFT INTO ROY CAMPBELL DR, LEFT INTO LANGENHOVEN ROAD, RIGHT INTO ARUM ROAD, RIGHT INTO ROY CAMPBELL DR, RIGHT INTO EUGENE MARAIS ROAD, RIGHT INTO SHERWOOD ROAD, RIGHT INTO DEVONSHIRE ROAD, LEFT INTO EDENDALE ROAD, RIGHT INTO LONGMARKET STREET, LEFT INTO RETIEF STREET, LEFT INTO CHURCH STREET, LEFT INTO OLD MARKET TO CITY TERMINUS.

> FROM CITY TERMINUS INTO COMMERCIAL ROAD, RIGHT INTO LOOP STREET, LEFT INTO EDENDALE ROAD, RIGHT INTO DEVONSHIRE, INTO EUGENE MARAIS TO TERMINUS AT NEW PRISON PMB.



LGKZNG48-2019-MAR

**REGION: ALL** 

## 12.4 NAPIERVILLE TO CITY TERMINUS (VIA MAYOR'S WALK).

INBOUND ROUTE: FROM TERMINUS AT NEW PRISON PMB INTO EUGENE MARAIS ROAD, LEFT INTO ROY CAMPBELL DR, LEFT INTO LANGENHOVEN ROAD, RIGHT INTO ARUM ROAD LEFT INTO ROY CAMPBELL DR, LEFT INTO NEVILLE ROAD, RIGHT INTO NIENABER ROAD, LEFT INTO NEVILLE ROAD, LEFT INTO GARDENS ROAD, RIGHT INTO BEVERLEY ROAD, RIGHT INTO LAFFAN ROAD, LEFT INTO NEVILLE ROAD, RIGHT INTO MAYOR'S WALK, INTO BERG STREET, RIGHT INTO RETIEF STREET, RIGHT INTO PIETERMARITZ STREET, LEFT INTO BOSHOFF, RIGHT INTO CHURCH STREET, LEFT INTO MARKET TO CITY TERMINUS.

## OUTBOUND ROUTE:

FROM CITY TERMINUS INTO COMMERCIAL ROAD, RIGHT INTO LOOP STREET LEFT INTO EDENDALE ROAD, RIGHT INTO DEVONSHIRE ROAD, INTO EUGENE MARAIS ROAD TO TERMINUS AT NEW PRISON PMB.

## **12.5** 5. SLANGSPRUIT TO CITY TERMINUS (PMB).

INBOUND ROUTE:FROM SLANGSPRUIT TERMINUS AT MATHUNGA ROAD, INTO SLANGSPRUIT ROAD, INTO BAKEWELL ROAD, LEFT INTO TURNBULL ROAD, INTO WHITE ROAD, TO GRANGE SCHOOL, RETURN TO TURNBULL ROAD, RIGHT INTO BAKEWELL ROAD, RIGHT INTO SLANGSPRUIT ROAD, INTO PENTRICH ROAD LEFT INTO CAMPS DRIFT ROAD, RIGHT INTO EDENDALE, RIGHT INTO LONGMARKET STREET, LEFT INTO RETIEF STREET, LEFT INTO CHURCH STREET, LEFT INTO OLD MARKET ROAD TO CITY TERMINUS.

OUTBOUND ROUTE: FROM CITY TERMINUS INTO COMMERCIAL ROAD, RIGHT INTO LOOP STREET, LEFT INTO EDENDALE ROAD, LEFT INTO CAMPS DRIFT ROAD, RIGHT INTO PENTRICH ROAD, INTO SLANGSPRUIT ROAD, LEFT INTO BAKEWELL, INTO TURNBULL ROAD, INTO WHITE ROAD, TO GRANGE SCHOOL RETURN TO TURNBULL ROAD, INTO BAKEWELL INTO SLANGSPRUIT ROAD TO TERMINUS AT MATHUNGA ROAD.

## **12.6** | 6. RICHMOND CREST TO CITY TERMINUS (PMB).

INBOUND ROUTE: FROM SOUTHGATE SHOPPING CENTRE / RICHMOND ROAD, INTO ALEXANDRA ROAD, LEFT INTO COLLEGE ROAD, INTO WEST STREET, RIGHT INTO LONGMARKET STREET, LEFT AT RETIEF STREET, LEFT INTO OLD MARKET ROAD TO CITY TERMINUS.

OUTBOUND ROUTE: FROM CITY TERMINUS INTO COMMERCIAL ROAD, RIGHT INTO LOOP STREET LEFT INTO WEST STREET, INTO COLLEGE ROAD, RIGHT INTO ALEXANDRA ROAD, INTO RICHMOND ROAD TO CORNER MURRAY ROAD AND RETURN TO SOUTHGATE SHOPPING CENTRE / RICHMOND ROAD TERMINUS.



LGKZNG48-2019-MAR

**REGION: ALL** 

#### **12.7** 7. FRANCE/NANAZANE/MPUMELELO.

INBOUND: FROM GRANGE TERMINUS-OFF WHITE TURNBULL (KPR0160) TO CITY TERMINAL-TAXI SERVICE (KPC0003).

ROUTE: WHITE, TURNBULL, BAKEWELL, SIKHUMBUSO NGWENYA (SLANGSPRUIT), UNNAMED ROAD (NANAZANE AREA), CORBETT, JORDAAN, UNNAMED (MPUMELELO AREA), ROUTE 9CREGGIE HADEBE (RICHMOND)FOXHILL, RETURN REGGIE HADEBE(RICHMOND), ALEXANDRA, COLLEGE, WEST, LANGALIBALELE (LONGMARKET)RETIEF, PIETERMARITZ, BOSHOFF, CHURCH, OLD MARKET.

OUTBOUND: FROM:CITY TERMINAL-BUS TAXI SERVICE (KPC0003) TO GRANGE TERMINUS-OFF WHITE TURNBULL (KPR0160)

ROOUTE: CHIEF ALBERT LUTHULI(COMMERCIAL), JABU NDLOVU(LOOP), WEST, COLLEGE, ALEXANDRA, REGGIE HADEBE(RICHMOND), FOXHILL, RETURN REGGIE HADEBE (RICHMOND), ROUTE9C, UNNAMED ROADS(FRANCE AREA) ROUTE9C ROUTE 7RETURN ROUTE 9C, UNNAMDE ROAD (MPUMELELO AREA) SIKHUMBUZONGWENYA (SLANGSPRUIT, BAKEWELL, TURNBULL WHITE.

ALTERNATE ROUTINGS.

#### INBOUND:

A: WHITE, TURNBULL, BAKEWELL, SIKHUMBUZO NGWENYA(SIKHUMBUZO NGWENYA (SLANGSPRUIT), UNNAMED ROAD (NANAZANE AREA), CORBETT, JORDAAN, UNNAMED ROADS (MPUMELELO AREA, ROUTE 9C, ROUTE 7 RETURN ROUTE 9C, UNNAMED ROADS(FRANCE AREA), ROUTE 9C REGGIE HADEBE(RICHMOND)FOXHILL, RETURN REGGIE HADEBE(RICHMOND) ALEXANDRA, ALAN PATON (DURBAN), LANGALIBALELE (LONGMARKET) RETIEF, PIETERMARITZ, BOSHOFF, CHURCH, OLD MARKET.

#### OUTBOUND:

A: CHIEF ALBERT LUTHULI(COMMERCIAL),ALAN PATON (DURBAN)ALEXANDRA, REGGIE HADEBE (RICHMOND), FOXHILL, RETURN REGGIE HADEBE (RICHMOND),ROUTE 9C,UNNAMED ROADS(FRANCE AREA) ROUTE 9C,ROUTE 7,RETURNROUTE 9C, UNNAMED ROADS(MPUMELELO AREA),SIKHUMBUZO NGWENYA(SLANGSPRUIT) BAKEWELL, TURNBULL, WHITE.

RESTRICTIONS

NONE.

SPECIAL CONDITIONS

NONE

DISPUTES AGAINST GRANGE &WESTGATE TAXI ASSOCIATION

NONE.



LGKZNG48-2019-MAR

**REGION: ALL** 

1) Application Number: APP0109532

3) Applicant: BR MKHIZE ID NO. 4803165657084

Association: BAMBANANI TAXI ASSOCIATION(KZN)

2) Gazette Number: LGKZNG48-2019-MAR

4) Applicant Address: P O BOX 2362 MARGATE

4275

5) Existing Licence Holder: NOT APPLICABLE

**ID NO.** NOT APPLICABLE

6) Existing Licence Holder Address:

NOT APPLICABLE

7) Type of application: NEW OPERATING LICENCE 8) Operating Licence Number: LKNKZN0153706

)) Vehicle Type: MINIBUS 10) 1 X 15 (SEATED) + 0 (STANDING)

11) Region: UGU-OGWINI

12.1 PORT EDWARD / BRAEMAR/IZINGOLWENI/ MARGATE ROUTE

STARTING POINT – BREAMER ROAD, IZINGOLWENI, PORT EDWARD TURN LEFT INTO BREAMER ROAD. PROCEED ALONG BREAMER ROAD TOWARDS IZINGOLWENI, TURN RIGHT- GRAVEL ROAD BREAMER /NZIMAKWE ROAD, ENKONENI STORE- DROP OFF AND PICK UP, PROCEED ALONG GRAVEL ROAD – ENKONENI TOWARDS NZIMAKWE, PROCEED ALONG, PASS ENTABENI SCHOOL, PROCEED SOMPISI STORE, TURN LEFT D861 TO WOZA, PROCEED TO BHAMBULA TAXI RANK, THONGASI ROAD TOWARDS PORT EDWARD, PROCEED PASS THONGASI SCHOOL, THONGASI TAXI RANK, BALULA ROAD, TURN RIGHT TOWARDS PORT EDWARD TAXI RANK, SAME ROUTINE BACK.

12.2 PORT EDWARD TO WOZA / NZIMAKWE ROUTE.

FROM PORT EDWARD TAXI RANK TURN RIGHT INTO MAIN ROAD ROBOT, PROCEED R61 TOLL TOWARDS MARGATE, PROCEED R61 PALM BEACH, TURN LEFT TOWARDS IZINGOLWENI. NZIMAKWE ROAD ---TARR ROAD, PROCEED TO MUNSTER ROAD ?MUNSTER SHOPPING CENTRE, TURN RIGHT INTO IZINGOLWENI GRAVEL ROAD PASS JERICHO STORE PICK UP AND DROP OFF AT GATE STORE, THONGASI ROAD D1097, TURN RIGHT D0861- WOZA ROAD, PROCEED STRAIGHT ALONG WOZA ROAD, TURN LEFT TO PORT EDWARD TAXI RANK.

12.3 PORT EDWARD - XOLO/ GCILIMA ROUTE

FROM PORT EDWARD / XOLO/ GCILIMA ROUTEPORT EDWARD TAXI RANK TOWARDS XOLO ROUTE TRIBAL AREA, PORT EDWARD/ IZINGOLWENI TARR ROAD, TURN RIGHT PENDUKA TOWARDS GCILIMA AND MARGATE TAXI RANK, PROCEED WITH GRAVEL ROAD --- PENDUKA MANZAMHLOPHE GRAVEL ROAD, PROCEED PASS JABULANI STORE D1095 GRAVEL XOLO SERVICE GRAVEL ROAD, PROCEED ALONG TOWARDS GCILIMA, KWA MKHIZE STORE? DROP OFF AND PICK UP, TURN LEFT TO D1092 NKOTHANENI, TURN AROUND AT NKOTHANENI/THUTHUKA TAXI RANK, TURN RIGHT OKHUSHWINI GRAVEL ROAD, THOKOTHE ROAD SERVICE DELIHLAZO TAXI RANK, TURN AROUND SAME BACK.

12.4 PORT EDWARD TO PORT SHEPSTONE

FROM PORT EDWARD TAXI RANK TURN RIGHT TO THE ROBOT, AT THE ROBOT TURN LEFT TO R61 AND PROCEED WITH R61 TOWARDS MUNSTER PICK UP AND DROP OFF AT MUNSTER, PROCEED TO TRAFALGAR PICK UP AND DROP OFF AND PROCEED TOWARDS SAN LAMEER PICK UP AND DROP OFF MARINA BEACH PROCEED TOWARDS SOUTHBROOM BUS STOP PICK UP AND DROP. PROCEED STRAIGHT WITH R61, TURN LEFT TO ALFORD ROAD AND TURN RIGHT WITH ALFORD TO R620, PROCEED WITH R620 MARINE DRIVE TO MANABA PICK UP AND DROP OFF AT MANABA BUS STOP, PROCEED WITH MARINE DRIVE UVONGO PICK UP AND DROP OFF UVONGO BUS STOP, PROCEED TO ST MICHAELS PICK UP AND DROP OFF AT ST MICHAELS, PROCEED TO SHELLY BEACH STOP AT ABRI SPIES PICK UP AND DROP OFF, PROCEED WITH MARINE DRIVE TOWARDS MC DONALDS FARM STOP AND DROP OFF PORT SHEPSTONE TECHNIKON PROCEED WITH R61TURN RIGHT AT QUARRY ROAD INTERSECTION TURN LEFT IN BAZLEY ROAD TURN LEFT INTO CORNNER ROAD TURN RIGHT IN MC ARTHUR STREET TURN RIGHT IN DENNIS SHEPSTONE TURN LEFT IN RYDER STREET ACROSS NELSON MANDELA INTO PORT SHEPSTONE TAXI RANK SAME ROUTE BACK TO PORT EDWARD. (CHANGE OF STARTING POINT) AS PER THE DECISION OF THE BOARD.



LGKZNG48-2019-MAR

**REGION: ALL** 

#### 12.5 PORT EDWARD TO MARGATE.

FROM PORT EDWARD TAXI RANK TURN RIGHT TO THE ROBOT, AT THE ROBOT TURN LEFT TO R61 AND PROCEED WITH R61 TOWARDS MUNSTER PICK UP AND DROP OFF AT MUNSTER, PROCEED TO TRAFALGAR PICK UP AND DROP OFF AND PROCEED TOWARDS SAN LAMEER PICK UP AND DROP OFF MARINA BEACH PROCEED TOWARDS SOUTHBROOM BUS STOP PICK UP AND DROP OFF, PROCEED STRAIGHT WITH R61, TURN LEFT TO ALFORD ROAD AND TURN RIGHT WITH ALFORD TO R620, PROCEED WITH R620 TO EMOYENI TAXI RANK, SAME ROUTE BACK TO THE RANK.

12.6 GCILIMA TO MARGATE GCILIMA TAXI RANK.

FROM GCILIMA R-D MARGATE, SERVICE TURN LEFT NKAMPINI-MBAMBI HIGH SCHOOL PICK UP DROP OFF MQADI STOPPING ZONE, TURN RIGHT D203- BHOKODISA, STOP AT MHLABULUNGILE SCHOOL, THANDOKUHLE STORE/SHAKA STORE DROP OFF AND PICK UP, PROCEED ALONG D203, TURN LEFT R61 TOWARDS MARGATE, TURN LEFT AT RAMSGATE TURN OFF, TURN RIGHT AT ALFORD AVENUE, TURN LEFT IN MARINE DRIVE, TURN INTO EMOYENI TAXI RANK, RETURN SAME BACK TO GCILIMA.

**12.7** MYUTSHINI TO MARGATE.

FROM MVUTSHINI STAR POINTS TAXI RANK, PROCEED WITH GRAVEL ROAD TO MANKUNTSHANE PICK UP AT MBHELE BUS STOP, TURN RIGHT TO D1091 AT BANGUNI STORE PICK UP BANGUNI STORE, PROCEED THEN TURN LEFT INTO GRAVEL ROAD OATLANDS TOWARDS GAMALAKHE, TURN RIGHT INTO FASCADALE ROAD TO RAMSGATE PICK UP AND DROP OFF RAMSGATE TURN LEFT WITH R620 TO MARGATE-PROCEED WITH MARINE DRIVE TURN RIGHT TO MARGATE TAXI RANK, SAME ROUTE BACK TO MVUTSHINI.

**12.8** 8.GCILIMA ROUTE TO MARGATE.

FROM GCILIMA TAXI RANK, GCILIMA ROAD, MARGATE SERVICE TURN LEFT NKAMPINI MBAMBI HIGH SCHOOL PICK UP AND DROP OFF, MQADI STOPPING ZONE TURN RIGHT D203 BHOKODISA, STOP AT MHLABULUNGILE SCHOOL, THANDOKUHLE / SHAKA STORE DROP OFF AND PICK UP, PROCEED ALONG D203, TURN LEFT AT R61 TOWARDS MARGATE, TURN LEFT AT RAMSGATE TURN OFF, TURN LEFT IN MARINE DRIVE, TURN RIGHT INTO EMOYENI TAXI RANK, AND RETURN OPPOSITE ROUTE BACK.

12.9 .LAMONT ROUTE- MARGATE .

FROM MANKUNTSHANE RANK, TURN RIGHT GRAVEL ROAD D1091, STOP MLONDE HIGH SCHOOL, PROCEED ALONG D1091 GRAVEL ROAD, DLAMINI STOP PICK UP AND DROP OFF, MTHOMBOTHI SCHOOL STOPPING ZONE, PROCEED ALONG TO LUDIMALA CLINIC --- PICK UP AND DROP OFF ZONE, LAMONT BIG STOP? DROP OFF AND PICK UP? DIP TANK, TURN OFF TO SERVICE ROAD NGWEMABALA, TURN TOWARDS SUNDUZA TAXI RANK. USE THE SAME ROUTE BACK TO MARGATE TAXI RANK AND RETURN.



LGKZNG48-2019-MAR

**REGION: ALL** 

1) **Application Number: APP0109537** 

3) **Applicant: SK NZAMA** ID NO. 7912045587085

Association: PMBURG LONG DISTANCE TAXI

ASSOCIATION

**Existing Licence Holder: A NZAMA** 

**ID NO.** 3107135106086

2) Gazette Number: LGKZNG48-2019-MAR

4) **Applicant Address:** 1140 MPHAFA ROAD **IMBALI** 3200

**Existing Licence Holder Address:** 

BENONI BENONI **BENONI KWA-ZULU NATAL** 1500

Type of application: DECEASED TRANSFER AND NEW 7)

OPERATING LICENCE

Vehicle Type: MINIBUS TAXI

11) Region: UMGUNGUNDLOVU

Operating Licence Number: LKNKZN0123088

10) 1 X 9-16 (SEATED) + 0 (STANDING)

12.1 PIETERMARITZBURG TO DURBAN

> FROM CHURCH ST RANK NO. 3 INTO OLD MARKET ST, INTO HENRIETTA ST, RIGHT INTO JABU NDLOVU ST, LEFT INTO CHIEF ALBERT LUTHULI ST, INTO ALAN PATON ST ONTO N3, INTO OLD DUTCH RD, TO ALICE ST RANK DBN.

ALTERNATIVE OUTBOUND ROUTE: FROM CHURCH ST RANK NO. 3 INTO OLD MARKET ST, INTO HENRIETTA ST, RIGHT INTO JABU NDLOVU ST, LEFT INTO CHIEF ALBERT LUTHULI ST, INTO ALAN PATON ST ONTO N3, ONTO M13, INTO OLD MAIN RD PINETOWN, DROP OFF PASSENGERS AT APPROVED RANK ON OLD MAIN RD IN PINETOWN, NO PICKING UP, FOLLOW OLD MAIN RD ONTO N3, INTO OLD DUTCH RD INTO ALICE STREET RANK DURBAN.

INBOUND ROUTE: FROM ALICE STREET RANK DURBAN DIRECTLY ONTO N3 TAKE OFF RAMP AT BHAMBATHA RD (OLD GREYTOWN RD), INTO CHURCH ST, RIGHT INTO EAST ST, LEFT INTO PIETERMARITZ ST LEFT INTO BOSHOFF ST RIGHT INTO CHURCH ST, RIGHT INTO OTTO ST, LEFT INTO PIETERMARITZ ST, LEFT INTO PINE ST, LEFT INTO CHURCH ST, RIGHT INTO WEST ST, LEFT INTO LANGALIBALELE ST, INTO OLD MARKET TO CHURCH ST RANK NO 3.

12.2 PIETERMARITZBURG - EMPANGENI (ASSOCIATION RESTRICTION: MAXIMUM 6 VEHICLES PER DAY)

OUTBOUND ROUTE: FROM CHURCH ST RANK NO. 3 INTO OLD MARKET ST, INTO HENRIETTA ST, RIGHT INTO JABU NDLOVU ST, LEFT INTO CHIEF ALBERT LUTHULI ST, INTO ALAN PATON ST ONTO N3, ONTO N2 TAKE OFF RAMP AT MAIN RD (R34) EMPANGENI TO APPROVED TAXI RANK AT EMPANGENI.

INBOUND ROUTE: FROM APPROVED TAXI RANK AT EMPANGENI DIRECTLY ONTO MAIN RD (R34) ONTO N2 ONTO N3 TAKE OFF RAMP AT BHAMBATHA RD (OLD GREYTOWN RD), INTO CHURCH ST, RIGHT INTO EAST ST, LEFT INTO PIETERMARITZ ST LEFT INTO BOSHOFF ST RIGHT INTO CHURCH ST, RIGHT INTO OTTO ST, LEFT INTO PIETERMARITZ ST, LEFT INTO PINE ST LEFT INTO CHURCH ST, RIGHT INTO WEST ST, LEFT INTO LANGALIBALELE ST, INTO OLD MARKET TO CHURCH ST RANK NO 3.

12.3 PIETERMARITZBURG - PORT SHEPSTONE (ASSOCIATION LIMIT: MAXIMUM 8 VEHICLES PER DAY)

**OUTBOUND ROUTE:** 

MARKET TO CHURCH ST RANK NO 3.

FROM CHURCH ST RANK NO. 3 INTO OLD MARKET ST, INTO HENRIETTA ST, RIGHT INTO JABU NDLOVU ST, LEFT INTO CHIEF ALBERT LUTHULI ST, INTO ALAN PATON ST ONTO N3, ONTO N2 SOUTH BOUND, TAKE OFF RAMP AT ORIBI TOLL PLAZA ONTO MAIN RD TO APPROVED TAXI RANK IN PORT SHEPSTONE, NO PICK UP AND RETURN TO PIETERMARITZBURG EMPTY. INBOUND ROUTE: FROM APPROVED TAXI RANK IN PORT SHEPSTONE NO PICK UP ONTO MAIN RD TO N2 NORTH BOUND AT ORIBI TOLL PLAZA, ONTO N3, TAKE OFF RAMP AT BHAMBATHA RD (OLD GREYTOWN RD), INTO CHURCH ST, RIGHT INTO EAST ST, LEFT INTO PIETERMARITZ ST LEFT INTO BOSHOFF ST RIGHT INTO CHURCH ST, RIGHT INTO OTTO ST, LEFT INTO PIETERMARITZ ST, LEFT INTO PINE ST, LEFT INTO CHURCH ST, RIGHT INTO WEST ST, LEFT INTO LANGALIBALELE ST, INTO OLD

This gazette is also available free online at www.gpwonline.co.za



LGKZNG48-2019-MAR

**REGION: ALL** 

12.4 PIETERMARITZBURG - ISIPINGO (ASSOCIATION LIMIT: MAXIMUM 10 VEHICLE PER DAY)

#### **OUTBOUND ROUTE:**

FROM CHURCH ST RANK NO. 3 INTO OLD MARKET ST, INTO HENRIETTA ST, RIGHT INTO JABU NDLOVU ST, LEFT INTO CHIEF ALBERT LUTHULI ST, INTO ALAN PATON ST ONTO N3, ONTO N2 SOUTH BOUND, TAKE OFF AMP AT R102 PROSPECTON RD, TO APPROVED TAXI RANK AT ISIPINGO. INBOUND ROUTE: FROM APPROVED TAXI RANK AT ISIPINGO ONTO PROSPECTON ROAD ONTO N2 NORTH BOUND, ONTO N3, TAKE OFF RAMP AT BHAMBATHA RD (OLD GREYTOWN RD), INTO CHURCH ST, RIGHT INTO EAST ST, LEFT INTO PIETERMARITZ ST INTO LEFT INTO BOSHOFF ST RIGHT INTO CHURCH ST, RIGHT INTO OTTO ST, LEFT INTO PIETERMARITZ ST, LEFT INTO PINE ST, LEFT INTO CHURCH ST, RIGHT INTO WEST ST, LEFT INTO LANGALIBALELE ST, INTO OLD MARKET TO CHURCH ST RANK NO 3.

12.5 PIETERMARITZBURG - KOKSTAD (ASSOCIATION LIMIT: MAXIMUM 15 VEHICLES PER DAY)

OUTBOUND ROUTE: FROM CHURCH ST RANK NO. 3 INTO OLD MARKET ST, INTO HENRIETTA ST, RIGHT INTO JABU NDLOVU ST, LEFT INTO CHIEF ALBERT LUTHULI ST, INTO ALAN PATON ST, LEFT INTO ALEXANDRA RD, ONTO RICHMOND RD ONTO R56, N2 SOUTH BOUND, TO APPROVED TAXI RANK IN KOKSTAD.

INBOUND ROUTE: FROM APPROVED TAXI RANK IN KOKSTAD ONTO N2 NORTH BOUND, ONTO R 56 ONTO RICHMOND RD, INTO ALEXANDRA RD, LEFT INTO CAMPS DRIFT RD, RIGHT ONTO EDENDALE RD, RIGHT INTO CHURCH ST, RIGHT INTO WEST ST, LEFT INTO LANGALIBALELE ST, LEFT INTO RETIEF ST, LEFT INTO CHURCH ST TO CHURCH ST RANK NO 3.

12.6 | PIETERMARITZBURG - UMZIMKHULU (ASSOCIATION LIMIT: MAXIMUM 8 VEHICLES PER DAY)

#### **OUTBOUND ROUTE:**

FROM CHURCH ST RANK NO. 3 INTO OLD MARKET ST, INTO HENRIETTA ST, RIGHT INTO JABU NDLOVU ST, LEFT INTO CHIEF ALBERT LUTHULI ST, INTO ALAN PATON ST, LEFT INTO ALEXANDRA RD, ONTO RICHMOND RD ONTO R56, TO APPROVED TAXI RANK AT UMZIMKHULU.

INBOUND ROUTE: FROM APPROVED TAXI RANK AT UMZIMKHULU ONTO R 56 ONTO RICHMOND RD, INTO ALEXANDRA RD, LEFT INTO CAMPS DRIFT RD, RIGHT ONTO EDENDALE RD, RIGHT INTO CHURCH ST, RIGHT INTO WEST ST, LEFT INTO LANGALIBALELE ST, LEFT INTO RETIEF ST LEFT INTO CHURCH ST TO CHURCH ST RANK NO 3.

12.7 PIETERMARITZBURG - IXOPO (ASSOCIATION LIMIT: MAXIMUM 20 VEHICLES PER DAY)

#### OUTBOUND ROUTE.

FROM CHURCH ST RANK NO. 3 INTO OLD MARKET ST, INTO HENRIETTA ST, RIGHT INTO JABU NDLOVU ST, LEFT INTO CHIEF ALBERT LUTHULI ST, INTO ALAN PATON ST, LEFT INTO ALEXANDRA RD, ONTO RICHMOND RD ONTO R56, TO APPROVED TAXI RANK AT IXOPO.

INBOUND ROUTE: FROM APPROVED TAXI RANK AT IXOPO ONTO R 56 ONTO RICHMOND RD, INTO ALEXANDRA RD, LEFT INTO CAMPS DRIFT RD, RIGHT ONTO EDENDALE RD, RIGHT INTO CHURCH ST, RIGHT INTO WEST ST, LEFT INTO LANGALIBALELE ST, LEFT INTO RETIEF ST LEFT INTO CHURCH ST TO CHURCH ST RANK NO 3.

12.8 PIETERMARITZBURG - RICHMOND (ASSOCIATION LIMIT: MAXIMUM 18 VEHICLES PER DAY)

#### OUTBOUND ROUTE:

FROM CHURCH ST RANK NO. 3 INTO OLD MARKET ST, INTO HENRIETTA ST, RIGHT INTO JABU NDLOVU ST, LEFT INTO CHIEF ALBERT LUTHULI ST, INTO ALAN PATON ST, LEFT INTO ALEXANDRA RD, ONTO RICHMOND RD ONTO R56, TO APPROVED TAXI RANK AT RICHMOND.

INBOUND ROUTE: FROM APPROVED TAXI RANK AT RICHMOND ONTO R 56 ONTO RICHMOND RD, INTO ALEXANDRA RD, LEFT INTO CAMPS DRIFT RD, RIGHT ONTO EDENDALE RD, RIGHT INTO CHURCH ST, RIGHT INTO WEST ST, LEFT INTO LANGALIBALELE ST, LEFT INTO RETIEF ST LEFT INTO CHURCH ST TO CHURCH ST RANK NO 3.

12.9 PIETERMARITZBURG - NEWCASTLE (ASSOCIATION LIMIT: 15 VEHICLES PER DAY)
OUTBOUND ROUTE: FROM CHURCH ST RANK NO 1. ONTO CHURCH ST, RIGHT INTO WEST ST, RIGHT

OUTBOUND ROUTE: FROM CHURCH ST RANK NO 1. ONTO CHURCH ST, RIGHT INTO WEST ST, RIGHT INTO VICTORIA RD, LEFT INTO CHATTERTON RD, INTO TOWN BUSH RD ONTO N3 NORTH BOUND ONTO N11 TO APPROVED TAXI RANK AT NEWCASTLE.

INBOUND ROUTE: FROM APPROVED TAXI RANK AT NEWCASTLE ONTO N11, ONTO N3 SOUTH BOUND INTO OFF RAMP AT BHAMBATHA RD (GREYTOWN RD), INTO CHURCH ST, RIGHT INTO OTTO ST, LEFT INTO PIETERMARITZ ST, INTO PINE ST TO CHURCH ST RANK NO 1.



LGKZNG48-2019-MAR

**REGION: ALL** 

12.10 | PIETERMARITZBURG - LADYSMITH (ASSOCIATION LIMIT: 15 VEHICLES PER DAY)

OUTBOUND ROUTE: FROM CHURCH ST RANK NO 1. ONTO CHURCH ST, RIGHT INTO WEST ST, RIGHT INTO VICTORIA RD, LEFT INTO CHATTERTON RD, INTO TOWN BUSH RD ONTO N3 NORTH BOUND ONTO N11 TO APPROVED TAXI RANK AT LADYSMITH.

INBOUND ROUTE: FROM APPROVED TAXI RANK AT LADYSMITH ONTO N11 ONTO N3 SOUTH BOUND, ONTO OFF RAMP AT BHAMBATHA RD (GREYTOWN RD), INTO CHURCH ST, RIGHT INTO OTTO ST, LEFT INTO PIETERMARITZ ST, INTO PINE ST TO CHURCH ST RANK NO 1.

12.11 PIETERMARITZBURG - ESTCOURT (ASSOCIATION LIMIT: 11 VEHICLES PER DAY)

OUTBOUND ROUTE: FROM CHURCH ST RANK NO 1. ONTO CHURCH ST, RIGHT INTO WEST ST, RIGHT INTO VICTORIA RD, LEFT INTO CHATTERTON RD, INTO TOWN BUSH RD ONTO N3 NORTH BOUND, OFF RAMP AT ESTCOURT SOUTH, ONTO R103 TO APPROVED TAXI RANK AT ESTCOURT.

INBOUND ROUTE: FROM APPROVED TAXI RANK AT ESTCOURT ONTO R 103 ONTO N3 SOUTH BOUND AT ESCOURT SOUTH ON RAMP, ONTO OFF RAMP AT BHAMBATHA RD (GREYTOWN RD), INTO CHURCH ST, RIGHT INTO OTTO ST, LEFT INTO PIETERMARITZ ST, INTO PINE ST TO CHURCH ST RANK NO 1.

12.12 | PIETERMARITZBURG - BERGVILLE (ASSOCIATION LIMIT: MAXIMUM 6 VEHICLES PER DAY)

OUTBOUND ROUTE: FROM CHURCH ST RANK NO 1. ONTO CHURCH ST, RIGHT INTO WEST ST, RIGHT INTO VICTORIA RD, LEFT INTO CHATTERTON RD, INTO TOWN BUSH RD ONTO N3 NORTH BOUND, ONTO R74 TO APPROVED TAXI RANK AT BERGVILLE, NO PICK UP AND RETURN TO PIETERMARITZBURG EMPTY.

INBOUND ROUTE: FROM APPROVED TAXI RANK AT BERGVILLE NO PICK UP ONTO R74 ONTO N3 SOUTH BOUND ONTO OFF RAMP AT BHAMBATHA RD (GREYTOWN RD), INTO CHURCH ST, RIGHT INTO OTTO ST, LEFT INTO PIETERMARITZ ST, INTO PINE ST TO CHURCH ST RANK NO 1.

**12.13** PIETERMARITZBURG - UNDERBERG VIA BULWER (ASSOCIATION LIMIT: MAXIMUM 12 VEHICLES PER DAY)

OUTBOUND ROUTE: FROM CHURCH ST TERMINAL NO 1 ONTO CHURCH ST, LEFT ONTO KEAT ST, INTO EDENDALE RD INTO MR 7, LEFT INTO R 617 DROP OFF AT APPROVED TAXI RANK IN BULWER CONTINUE ON R617 TO APPROVED TAXI RANK IN UNDERBURG.

INBOUND ROUTE: FROM APPROVED TAXI RANK IN UNDERBURG ONTO R 617 TO APPROVED TAXI RANK AT BULWER. NO DROP OFF, ONLY PICK UP AT BULWER TAXI RANK, PROCEED ALONG R 617, LEFT INTO MR7 INTO EDENDALE RD, RIGHT INTO CHURCH ST, LEFT INTO EAST ST, LEFT INTO PIETERMARITZ ST, LEFT INTO PINE ST TO CHURCH ST TERMINAL NO 1.

12.14 PIETERMARITZBURG - MATATIELE (ASSOCIATION LIMIT: MAXIMUM 20 VEHICLES PER DAY)

#### **OUTBOUND ROUTE:**

FROM CHURCH ST RANK NO. 2 ONTO CHURCH ST, LEFT INTO KEAT ST, INTO EDENDALE RD, LEFT INTO CAMPS DRIFT RD, RIGHT INTO ALEXANDRA RD, INTO RICHMOND RD, INTO R 56 INTO N2 BACK ONTO R 56 TO APPROVED TAXI RANK AT MATATIELE.

INBOUND ROUTE: FROM APPROVED TAXI RANK AT MATATIELE ONTO R 56 ONTO N2 ONTOR 56 INTO RICHMOND RD, INTO ALEXANDRA RD, LEFT INTO CAMPS DRIFT RD, RIGHT INTO EDENDALE RD, RIGHT INTO CHURCH ST, RIGHT INTO WEST ST, LEFT INTO LANGILEBALELE LEFT INTO OLD MARKET LEFT INTO CHURCH ST, RIGHT INTO OTTO ST, LEFT INTO PIETERMARITZ ST, LEFT INTO PINE ST, TO CHURCH ST RANK NO 2.

12.15 PIETERMARITZBURG - GREYTOWN (ASSOCIATION LIMIT: 25 VEHICLES PER DAY)

OUTBOUND ROUTE: FROM DORPSPRUIT TAXI TERMINAL ONTO BHAMBATHA RD ONTO R33 TO APPROVED TAXI RANK IN GREYTOWN.

INBOUND ROUTE: FROM APPROVED TAXI RANK IN GREYTOWN ONTO R33 ONTO BHAMBATHA RD INTO CHURCH ST, LEFT INTO WEST ST LEFT INTO LANGALIBALELE ST LEFT INTO EAST ST, RIGHT INTO CHURCH ST, INTO BHAMBATHA RD TO DORPSPRUIT TAXI TERMINAL.



LGKZNG48-2019-MAR

**REGION: ALL** 

12.16 | PIETERMARITZBURG - KRANSKOP (ASSOCIATION LIMIT: MAXIMUM 10 VEHICLES PER DAY)

OUTBOUND ROUTE: FROM DORPSPRUIT TAXI TERMINAL ONTO BHAMBATHA RD ONTO R33 ONTO R74 TO APPROVED TAXI RANK IN KRANSKOP.

INBOUND ROUTE: FROM APPROVED TAXI RANK IN KRANSKOP ONTO R74 ONTO R33 ONTO BHAMBATHA RD INTO CHURCH ST, LEFT INTO WEST ST LEFT INTO LANGALIBALELE ST LEFT INTO EAST ST, RIGHT INTO CHURCH ST, INTO BHAMBATHA RD TO DORPSPRUIT TAXI TERMINAL.

12.17 PIETERMARITZBURG - NEW HANOVER (ASSOCIATION LIMIT: MAXIMUM 10 VEHICLES PER DAY)

**OUTBOUND ROUTE:** 

FROM DORPSPRUIT TAXI TERMINAL ONTO BHAMBATHA RD ONTO R33 TO APPROVED TAXI RANK AT NEW HANOVER, NO PICK UP OF PASSENGERS AND RETURN TO PIETERMARITZBURG EMPTY.

INBOUND ROUTE: FROM APPROVED TAXI RANK IN NEW HANOVER NO PICK UP PASSENGERS ONTO R33 ONTO BHAMBATHA RD INTO CHURCH ST, LEFT INTO WEST ST LEFT INTO LANGALIBALELE ST LEFT INTO EAST ST, RIGHT INTO CHURCH ST, INTO BHAMBATHA RD TO DORPSPRUIT TAXI TERMINAL.

12.18 | PIETERMARITZBURG - MOOI RIVER (ASSOCIATION LIMIT: MAXIMUM 10 VEHICLES PER DAY)

OUTBOUND ROUTE: FROM DORPSRUIT TAXI TERMINAL ONTO BHAMBATHA RD ONTO N3 NORTHBOUND TO APPROVED TAXI RANK AT MOOI RIVER.

INBOUND ROUTE: FROM APPROVED TAXI RANK AT MOOI RIVER ONTO N3 SOUTHBOUND TO BHAMBATHA RD INTO CHURCH ST, RIGHT INTO OTTO ST, LEFT INTO PIETERMARITZ ST, LEFT INTO PINE ST, LEFT INTO CHURCH ST, RIGHT INTO WEST ST, LEFT INTO LANGALIBALELE ST LEFT INTO EAST ST, RIGHT INTO CHURCH ST TO DORPSPRUIT TAXI TERMINAL.

12.19 | PIETERMARITZBURG – UMTATA

OUTBOUND ROUTE:

FROM CHURCH ST RANK NO. 3 INTO OLD MARKET ST, INTO HENRIETTA ST, RIGHT INTO JABU NDLOVU ST, LEFT INTO CHIEF ALBERT LUTHULI ST, INTO ALAN PATON ST, LEFT INTO ALEXANDRA RD, ONTO RICHMOND RD ONTO R56, N2 SOUTH BOUND, TO APPROVED TAXI RANK AT UMTATA.

INBOUND ROUTE:

FROM APPROVED TAXI RANK AT UMTATA ONTO N2 NORTH BOUND, ONTO R56 ONTO RICHMOND RD, INTO ALEXANDRA RD, LEFT INTO CAMPS DRIFT RD, RIGHT ONTO EDENDALE RD, RIGHT INTO CHURCH ST, RIGHT INTO WEST ST, LEFT INTO LANGALIBALELE ST, LEFT INTO RETIEF ST LEFT INTO CHURCH ST TO CHURCH ST RANK NO 3.

12.20 PIETERMARITZBURG – HARRISMITH

**OUTBOUND ROUTE:** 

FROM CHURCH ST RANK NO 1. ONTO CHURCH ST, RIGHT INTO WEST ST, RIGHT INTO VICTORIA RD, LEFT INTO CHATTERTON RD, INTO TOWN BUSH RD ONTO N3 NORTH BOUND, TO APPROVED TAXI RANK AT HARRISMITH.

NO PICK UP OF PASSENGERS AND RETURN TO PIETERMARITZBURG EMPTY.

INBOUND ROUTE:

FROM APPROVED TAXI RANK AT HARRISMITH (NO PICK UP OF PASSENGERS) ONTO N3 SOUTH BOUND ONTO OFF RAMP AT BHAMBATHA RD (GREYTOWN RD), INTO CHURCH ST, RIGHT INTO OTTO ST, LEFT INTO PIETERMARITZ ST, INTO PINE ST TO CHURCH ST RANK NO 1.



LGKZNG48-2019-MAR

**REGION: ALL** 

#### 12.21 PIETERMARITZBURG- JOHANNESBURG

**OUTBOUND ROUTE:** 

FROM CHURCH ST RANK NO 2 ONTO CHURCH ST, RIGHT INTO WEST ST, RIGHT INTO VICTORIA RD, LEFT INTO CHATTERTON RD, INTO TOWN BUSH RD ONTO N3 NORTH BOUND INTO M2 INTO RISSIK ST LEFT INTO JEPPE ST, RIGHT INTO SAUER ST, RIGHT INTO BREE ST, LEFT INTO WANDERERS ST TO WANDERERS STREET TAXI RANK IN JOHANNESBURG.

#### INBOUND ROUTE:

FROM WANDERERS TAXI RANK IN JOHANNESBURG ONTO N3 INTO BHAMBATHA RD INTO CHURCH ST, RIGHT INTO OTTO ST, LEFT INTO PIETERMARITZ ST, LEFT INTO PINE ST, TO CHURCH ST RANK NO 2

12.22 APPLICABLE TO ALL ROUTES - NO DROPPING OFF EN ROUTE UNLESS SCONDITIONS/RESTRICTIONS

PASSENGERS MAY BE PICKED UP AND/OR SET DOWN ONLY AT DESIGNATED TAXI RANK OR TAXI STOP, WHICH SHALL EXCLUDE BUS STOPS.

ENTRY OR RANKING ON PRIVATE PROPERTY IS NOT PERMITTED WITHOUT PERMISSION OF THE LANDLORD, A COPY OF WHICH MUST BE SUPPLIED TO THE BOARD BEFORE ISSUE OPERATING LICENSE.

WITHOUT HAVING ENTERED INTO AN AGREEMENT WITH OTHER OPERATORS ON A COMMON ROUTE, AS CONTEMPLATED BY SECTION 88 (2) (B) OF ACT 22 OF 2000, THE PICKING UP OR SETTING DOWN OF PASSENGERS ON SUCH ROUTE IS NOT PERMITTED. A COPY OF SUCH AGREEMENT MUST BE SUPPLIED TO THE BOARD.

AT RANKS, WHETHER ON -STREET OR OFF-STREET, ONLY THE TAXIS THAT CAN BE ACCOMMODATED IN THE DEMARCATED AREA MAY OCCUPY THE RANK, EXCESS VEHICLES MUST HOLD ELSEWHERE AT DESIGNATED HOLDING AREAS.

RANK PERMITS OR LETTERS OF AUTHORITY MUST BE PRODUCED IN RESPECT OF ALL RANKS IN MUNICIPAL ARREARS, IN PARTICULAR MAJOR TOWNS AND CITIES.

THE ALLOCATION OF ANY ROUTE OR PORTION OF A ROUTE IS SUBJECT TO THE CONDITION THAT IT HAS BEEN APPROVED AND ALLOCATED IN GOOD FAITH AND THAT SUCH ROUTE WILL BE INVALID SHOULD IT TRANSPIRE THAT THE ROUTE OR PORTION THEREOF WILL, OR HAS CAUSED CONFLICT DUE TO IT HAVING BEEN APPROVED BASED ON INCORRECT OR FALSE INFORMATION SUPPLIED TO THE BOARD OR AS A RESULT OF AN ERROR. IN SUCH INSTANCE THE OPERATING LICENSE MUST BE RETURNED TO THE BOARD FOR CORRECTION.

THE VEHICLE MUST BE COVERED BY MOTOR VEHICLE INSURANCE AS WELL AS PERSONAL LIABILITY INSURANCE.

PECIFIED.



LGKZNG48-2019-MAR

**REGION: ALL** 

1) **Application Number: APP0109540** 

3) Applicant: SK NZAMA ID NO. 7912045587085

Association: PMBURG LONG DISTANCE TAXI

ASSOCIATION

7)

**Existing Licence Holder: A NZAMA** 

ID NO. 3107135106086

2) Gazette Number: LGKZNG48-2019-MAR

**Operating Licence Number:** LKNKZN017413

4) **Applicant Address:** 1140 MPHAFA ROAD **IMBALI UNIT 1** 3217

6) **Existing Licence Holder Address:** 

BENONI BENONI **BENONI KWA-ZULU NATAL** 1500

Type of application: DECEASED TRANSFER AND NEW 8)

**OPERATING LICENCE** 

Vehicle Type: MINIBUS TAXI 10) 1 X 9-16 (SEATED) + 0 (STANDING)

11) Region: UMGUNGUNDLOVU

12.1 PIETERMARITZBURG TO DURBAN

> FROM CHURCH ST RANK NO. 3 INTO OLD MARKET ST, INTO HENRIETTA ST, RIGHT INTO JABU NDLOVU ST, LEFT INTO CHIEF ALBERT LUTHULI ST, INTO ALAN PATON ST ONTO N3, INTO OLD DUTCH RD, TO ALICE ST RANK DBN.

ALTERNATIVE OUTBOUND ROUTE: FROM CHURCH ST RANK NO. 3 INTO OLD MARKET ST, INTO HENRIETTA ST, RIGHT INTO JABU NDLOVU ST, LEFT INTO CHIEF ALBERT LUTHULI ST, INTO ALAN PATON ST ONTO N3. ONTO M13. INTO OLD MAIN RD PINETOWN, DROP OFF PASSENGERS AT APPROVED RANK ON OLD MAIN RD IN PINETOWN, NO PICKING UP, FOLLOW OLD MAIN RD ONTO N3, INTO OLD DUTCH RD INTO ALICE STREET RANK DURBAN.

INBOUND ROUTE: FROM ALICE STREET RANK DURBAN DIRECTLY ONTO N3 TAKE OFF RAMP AT BHAMBATHA RD (OLD GREYTOWN RD), INTO CHURCH ST, RIGHT INTO EAST ST, LEFT INTO PIETERMARITZ ST LEFT INTO BOSHOFF ST RIGHT INTO CHURCH ST, RIGHT INTO OTTO ST, LEFT INTO PIETERMARITZ ST, LEFT INTO PINE ST, LEFT INTO CHURCH ST, RIGHT INTO WEST ST, LEFT INTO LANGALIBALELE ST, INTO OLD MARKET TO CHURCH ST RANK NO 3.

12.2 PIETERMARITZBURG - EMPANGENI (ASSOCIATION RESTRICTION: MAXIMUM 6 VEHICLES PER DAY)

OUTBOUND ROUTE: FROM CHURCH ST RANK NO. 3 INTO OLD MARKET ST, INTO HENRIETTA ST, RIGHT INTO JABU NDLOVU ST, LEFT INTO CHIEF ALBERT LUTHULI ST, INTO ALAN PATON ST ONTO N3, ONTO N2 TAKE OFF RAMP AT MAIN RD (R34) EMPANGENI TO APPROVED TAXI RANK AT EMPANGENI.

INBOUND ROUTE: FROM APPROVED TAXI RANK AT EMPANGENI DIRECTLY ONTO MAIN RD (R34) ONTO N2 ONTO N3 TAKE OFF RAMP AT BHAMBATHA RD (OLD GREYTOWN RD), INTO CHURCH ST, RIGHT INTO EAST ST, LEFT INTO PIETERMARITZ ST LEFT INTO BOSHOFF ST RIGHT INTO CHURCH ST, RIGHT INTO OTTO ST, LEFT INTO PIETERMARITZ ST, LEFT INTO PINE ST LEFT INTO CHURCH ST, RIGHT INTO WEST ST, LEFT INTO LANGALIBALELE ST, INTO OLD MARKET TO CHURCH ST RANK NO 3.

12.3 PIETERMARITZBURG - PORT SHEPSTONE (ASSOCIATION LIMIT: MAXIMUM 8 VEHICLES PER DAY)

**OUTBOUND ROUTE:** 

FROM CHURCH ST RANK NO. 3 INTO OLD MARKET ST, INTO HENRIETTA ST, RIGHT INTO JABU NDLOVU ST, LEFT INTO CHIEF ALBERT LUTHULI ST, INTO ALAN PATON ST ONTO N3, ONTO N2 SOUTH BOUND, TAKE OFF RAMP AT ORIBI TOLL PLAZA ONTO MAIN RD TO APPROVED TAXI RANK IN PORT SHEPSTONE, NO PICK UP AND RETURN TO PIETERMARITZBURG EMPTY. INBOUND ROUTE: FROM APPROVED TAXI RANK IN PORT SHEPSTONE NO PICK UP ONTO MAIN RD TO N2 NORTH BOUND AT ORIBI TOLL PLAZA, ONTO N3, TAKE OFF RAMP AT BHAMBATHA RD (OLD GREYTOWN RD), INTO CHURCH ST, RIGHT INTO EAST ST, LEFT INTO PIETERMARITZ ST LEFT INTO BOSHOFF ST RIGHT INTO CHURCH ST, RIGHT INTO OTTO ST, LEFT INTO PIETERMARITZ ST, LEFT INTO PINE ST, LEFT INTO CHURCH ST, RIGHT INTO WEST ST, LEFT INTO LANGALIBALELE ST, INTO OLD MARKET TO CHURCH ST RANK NO 3.



LGKZNG48-2019-

**REGION: ALL** 

12.4 PIETERMARITZBURG - ISIPINGO (ASSOCIATION LIMIT: MAXIMUM 10 VEHICLE PER DAY)

#### OUTBOUND ROUTE:

FROM CHURCH ST RANK NO. 3 INTO OLD MARKET ST, INTO HENRIETTA ST, RIGHT INTO JABU NDLOVU ST, LEFT INTO CHIEF ALBERT LUTHULI ST, INTO ALAN PATON ST ONTO N3, ONTO N2 SOUTH BOUND, TAKE OFF AMP AT R102 PROSPECTON RD, TO APPROVED TAXI RANK AT ISIPINGO. INBOUND ROUTE: FROM APPROVED TAXI RANK AT ISIPINGO ONTO PROSPECTON ROAD ONTO N2 NORTH BOUND, ONTO N3, TAKE OFF RAMP AT BHAMBATHA RD (OLD GREYTOWN RD), INTO CHURCH ST, RIGHT INTO EAST ST, LEFT INTO PIETERMARITZ ST INTO LEFT INTO BOSHOFF ST RIGHT INTO CHURCH ST, RIGHT INTO OTTO ST, LEFT INTO PIETERMARITZ ST, LEFT INTO PINE ST, LEFT INTO CHURCH ST, RIGHT INTO WEST ST, LEFT INTO LANGALIBALELE ST, INTO OLD MARKET TO CHURCH ST RANK NO 3.

12.5 PIETERMARITZBURG - KOKSTAD (ASSOCIATION LIMIT: MAXIMUM 15 VEHICLES PER DAY)

OUTBOUND ROUTE: FROM CHURCH ST RANK NO. 3 INTO OLD MARKET ST, INTO HENRIETTA ST, RIGHT INTO JABU NDLOVU ST, LEFT INTO CHIEF ALBERT LUTHULI ST, INTO ALAN PATON ST, LEFT INTO ALEXANDRA RD, ONTO RICHMOND RD ONTO R56, N2 SOUTH BOUND, TO APPROVED TAXI RANK IN KOKSTAD.

INBOUND ROUTE: FROM APPROVED TAXI RANK IN KOKSTAD ONTO N2 NORTH BOUND, ONTO R 56 ONTO RICHMOND RD, INTO ALEXANDRA RD, LEFT INTO CAMPS DRIFT RD, RIGHT ONTO EDENDALE RD, RIGHT INTO CHURCH ST, RIGHT INTO WEST ST, LEFT INTO LANGALIBALELE ST, LEFT INTO RETIEF ST, LEFT INTO CHURCH ST TO CHURCH ST RANK NO 3.

12.6 | PIETERMARITZBURG - UMZIMKHULU (ASSOCIATION LIMIT: MAXIMUM 8 VEHICLES PER DAY)

#### **OUTBOUND ROUTE:**

FROM CHURCH ST RANK NO. 3 INTO OLD MARKET ST, INTO HENRIETTA ST, RIGHT INTO JABU NDLOVU ST, LEFT INTO CHIEF ALBERT LUTHULI ST, INTO ALAN PATON ST, LEFT INTO ALEXANDRA RD, ONTO RICHMOND RD ONTO R56, TO APPROVED TAXI RANK AT UMZIMKHULU.

INBOUND ROUTE: FROM APPROVED TAXI RANK AT UMZIMKHULU ONTO R 56 ONTO RICHMOND RD, INTO ALEXANDRA RD, LEFT INTO CAMPS DRIFT RD, RIGHT ONTO EDENDALE RD, RIGHT INTO CHURCH ST, RIGHT INTO WEST ST, LEFT INTO LANGALIBALELE ST, LEFT INTO RETIEF ST LEFT INTO CHURCH ST TO CHURCH ST RANK NO 3.

12.7 PIETERMARITZBURG - IXOPO (ASSOCIATION LIMIT: MAXIMUM 20 VEHICLES PER DAY)

#### OUTBOUND ROUTE.

FROM CHURCH ST RANK NO. 3 INTO OLD MARKET ST, INTO HENRIETTA ST, RIGHT INTO JABU NDLOVU ST, LEFT INTO CHIEF ALBERT LUTHULI ST, INTO ALAN PATON ST, LEFT INTO ALEXANDRA RD, ONTO RICHMOND RD ONTO R56, TO APPROVED TAXI RANK AT IXOPO.

INBOUND ROUTE: FROM APPROVED TAXI RANK AT IXOPO ONTO R 56 ONTO RICHMOND RD, INTO ALEXANDRA RD, LEFT INTO CAMPS DRIFT RD, RIGHT ONTO EDENDALE RD, RIGHT INTO CHURCH ST, RIGHT INTO WEST ST, LEFT INTO LANGALIBALELE ST, LEFT INTO RETIEF ST LEFT INTO CHURCH ST TO CHURCH ST RANK NO 3.

12.8 | PIETERMARITZBURG - RICHMOND (ASSOCIATION LIMIT: MAXIMUM 18 VEHICLES PER DAY)

#### OUTBOUND ROUTE:

FROM CHURCH ST RANK NO. 3 INTO OLD MARKET ST, INTO HENRIETTA ST, RIGHT INTO JABU NDLOVU ST, LEFT INTO CHIEF ALBERT LUTHULI ST, INTO ALAN PATON ST, LEFT INTO ALEXANDRA RD, ONTO RICHMOND RD ONTO R56, TO APPROVED TAXI RANK AT RICHMOND.

INBOUND ROUTE: FROM APPROVED TAXI RANK AT RICHMOND ONTO R 56 ONTO RICHMOND RD, INTO ALEXANDRA RD, LEFT INTO CAMPS DRIFT RD, RIGHT ONTO EDENDALE RD, RIGHT INTO CHURCH ST, RIGHT INTO WEST ST, LEFT INTO LANGALIBALELE ST, LEFT INTO RETIEF ST LEFT INTO CHURCH ST TO CHURCH ST RANK NO 3.

**12.9** | PIETERMARITZBURG - NEWCASTLE (ASSOCIATION LIMIT: 15 VEHICLES PER DAY)

OUTBOUND ROUTE: FROM CHURCH ST RANK NO 1. ONTO CHURCH ST, RIGHT INTO WEST ST, RIGHT INTO VICTORIA RD, LEFT INTO CHATTERTON RD, INTO TOWN BUSH RD ONTO N3 NORTH BOUND ONTO N11 TO APPROVED TAXI RANK AT NEWCASTLE.

INBOUND ROUTE: FROM APPROVED TAXI RANK AT NEWCASTLE ONTO N11, ONTO N3 SOUTH BOUND INTO OFF RAMP AT BHAMBATHA RD (GREYTOWN RD), INTO CHURCH ST, RIGHT INTO OTTO ST, LEFT INTO PIETERMARITZ ST, INTO PINE ST TO CHURCH ST RANK NO 1.



LGKZNG48-2019-MAR

**REGION: ALL** 

12.10 | PIETERMARITZBURG - LADYSMITH (ASSOCIATION LIMIT: 15 VEHICLES PER DAY)

OUTBOUND ROUTE: FROM CHURCH ST RANK NO 1. ONTO CHURCH ST, RIGHT INTO WEST ST, RIGHT INTO VICTORIA RD, LEFT INTO CHATTERTON RD, INTO TOWN BUSH RD ONTO N3 NORTH BOUND ONTO N11 TO APPROVED TAXI RANK AT LADYSMITH.

INBOUND ROUTE: FROM APPROVED TAXI RANK AT LADYSMITH ONTO N11 ONTO N3 SOUTH BOUND, ONTO OFF RAMP AT BHAMBATHA RD (GREYTOWN RD), INTO CHURCH ST, RIGHT INTO OTTO ST, LEFT INTO PIETERMARITZ ST, INTO PINE ST TO CHURCH ST RANK NO 1.

12.11 PIETERMARITZBURG - ESTCOURT (ASSOCIATION LIMIT: 11 VEHICLES PER DAY)

OUTBOUND ROUTE: FROM CHURCH ST RANK NO 1. ONTO CHURCH ST, RIGHT INTO WEST ST, RIGHT INTO VICTORIA RD, LEFT INTO CHATTERTON RD, INTO TOWN BUSH RD ONTO N3 NORTH BOUND, OFF RAMP AT ESTCOURT SOUTH, ONTO R103 TO APPROVED TAXI RANK AT ESTCOURT.

INBOUND ROUTE: FROM APPROVED TAXI RANK AT ESTCOURT ONTO R 103 ONTO N3 SOUTH BOUND AT ESCOURT SOUTH ON RAMP, ONTO OFF RAMP AT BHAMBATHA RD (GREYTOWN RD), INTO CHURCH ST, RIGHT INTO OTTO ST, LEFT INTO PIETERMARITZ ST, INTO PINE ST TO CHURCH ST RANK NO 1.

12.12 | PIETERMARITZBURG - BERGVILLE (ASSOCIATION LIMIT: MAXIMUM 6 VEHICLES PER DAY)

OUTBOUND ROUTE: FROM CHURCH ST RANK NO 1. ONTO CHURCH ST, RIGHT INTO WEST ST, RIGHT INTO VICTORIA RD, LEFT INTO CHATTERTON RD, INTO TOWN BUSH RD ONTO N3 NORTH BOUND, ONTO R74 TO APPROVED TAXI RANK AT BERGVILLE, NO PICK UP AND RETURN TO PIETERMARITZBURG EMPTY.

INBOUND ROUTE: FROM APPROVED TAXI RANK AT BERGVILLE NO PICK UP ONTO R74 ONTO N3 SOUTH BOUND ONTO OFF RAMP AT BHAMBATHA RD (GREYTOWN RD), INTO CHURCH ST, RIGHT INTO OTTO ST, LEFT INTO PIETERMARITZ ST, INTO PINE ST TO CHURCH ST RANK NO 1.

12.13 PIETERMARITZBURG - UNDERBERG VIA BULWER (ASSOCIATION LIMIT: MAXIMUM 12 VEHICLES PER DAY)

OUTBOUND ROUTE: FROM CHURCH ST TERMINAL NO 1 ONTO CHURCH ST, LEFT ONTO KEAT ST, INTO EDENDALE RD INTO MR 7, LEFT INTO R 617 DROP OFF AT APPROVED TAXI RANK IN BULWER CONTINUE ON R617 TO APPROVED TAXI RANK IN UNDERBURG.

INBOUND ROUTE: FROM APPROVED TAXI RANK IN UNDERBURG ONTO R 617 TO APPROVED TAXI RANK AT BULWER. NO DROP OFF, ONLY PICK UP AT BULWER TAXI RANK, PROCEED ALONG R 617, LEFT INTO MR7 INTO EDENDALE RD, RIGHT INTO CHURCH ST, LEFT INTO EAST ST, LEFT INTO PIETERMARITZ ST, LEFT INTO PINE ST TO CHURCH ST TERMINAL NO 1.

12.14 PIETERMARITZBURG - MATATIELE (ASSOCIATION LIMIT: MAXIMUM 20 VEHICLES PER DAY)

#### **OUTBOUND ROUTE:**

FROM CHURCH ST RANK NO. 2 ONTO CHURCH ST, LEFT INTO KEAT ST, INTO EDENDALE RD, LEFT INTO CAMPS DRIFT RD, RIGHT INTO ALEXANDRA RD, INTO RICHMOND RD, INTO R 56 INTO N2 BACK ONTO R 56 TO APPROVED TAXI RANK AT MATATIELE.

INBOUND ROUTE: FROM APPROVED TAXI RANK AT MATATIELE ONTO R 56 ONTO N2 ONTOR 56 INTO RICHMOND RD, INTO ALEXANDRA RD, LEFT INTO CAMPS DRIFT RD, RIGHT INTO EDENDALE RD, RIGHT INTO CHURCH ST, RIGHT INTO WEST ST, LEFT INTO LANGILEBALELE LEFT INTO OLD MARKET LEFT INTO CHURCH ST, RIGHT INTO OTTO ST, LEFT INTO PIETERMARITZ ST, LEFT INTO PINE ST, TO CHURCH ST RANK NO 2.

12.15 PIETERMARITZBURG - GREYTOWN (ASSOCIATION LIMIT: 25 VEHICLES PER DAY)

OUTBOUND ROUTE: FROM DORPSPRUIT TAXI TERMINAL ONTO BHAMBATHA RD ONTO R33 TO APPROVED TAXI RANK IN GREYTOWN.

INBOUND ROUTE: FROM APPROVED TAXI RANK IN GREYTOWN ONTO R33 ONTO BHAMBATHA RD INTO CHURCH ST, LEFT INTO WEST ST LEFT INTO LANGALIBALELE ST LEFT INTO EAST ST, RIGHT INTO CHURCH ST, INTO BHAMBATHA RD TO DORPSPRUIT TAXI TERMINAL.



LGKZNG48-2019-MAR

**REGION: ALL** 

12.16 PIETERMARITZBURG - KRANSKOP (ASSOCIATION LIMIT: MAXIMUM 10 VEHICLES PER DAY)

OUTBOUND ROUTE: FROM DORPSPRUIT TAXI TERMINAL ONTO BHAMBATHA RD ONTO R33 ONTO R74 TO APPROVED TAXI RANK IN KRANSKOP.

INBOUND ROUTE: FROM APPROVED TAXI RANK IN KRANSKOP ONTO R74 ONTO R33 ONTO BHAMBATHA RD INTO CHURCH ST, LEFT INTO WEST ST LEFT INTO LANGALIBALELE ST LEFT INTO EAST ST, RIGHT INTO CHURCH ST, INTO BHAMBATHA RD TO DORPSPRUIT TAXI TERMINAL.

12.17 PIETERMARITZBURG - NEW HANOVER (ASSOCIATION LIMIT: MAXIMUM 10 VEHICLES PER DAY)

**OUTBOUND ROUTE:** 

FROM DORPSPRUIT TAXI TERMINAL ONTO BHAMBATHA RD ONTO R33 TO APPROVED TAXI RANK AT NEW HANOVER, NO PICK UP OF PASSENGERS AND RETURN TO PIETERMARITZBURG EMPTY.

INBOUND ROUTE: FROM APPROVED TAXI RANK IN NEW HANOVER NO PICK UP PASSENGERS ONTO R33 ONTO BHAMBATHA RD INTO CHURCH ST, LEFT INTO WEST ST LEFT INTO LANGALIBALELE ST LEFT INTO EAST ST, RIGHT INTO CHURCH ST, INTO BHAMBATHA RD TO DORPSPRUIT TAXI TERMINAL.

12.18 | PIETERMARITZBURG - MOOI RIVER (ASSOCIATION LIMIT: MAXIMUM 10 VEHICLES PER DAY)

OUTBOUND ROUTE: FROM DORPSRUIT TAXI TERMINAL ONTO BHAMBATHA RD ONTO N3 NORTHBOUND TO APPROVED TAXI RANK AT MOOI RIVER.

INBOUND ROUTE: FROM APPROVED TAXI RANK AT MOOI RIVER ONTO N3 SOUTHBOUND TO BHAMBATHA RD INTO CHURCH ST, RIGHT INTO OTTO ST, LEFT INTO PIETERMARITZ ST, LEFT INTO PINE ST, LEFT INTO CHURCH ST, RIGHT INTO WEST ST, LEFT INTO LANGALIBALELE ST LEFT INTO EAST ST, RIGHT INTO CHURCH ST TO DORPSPRUIT TAXI TERMINAL.

12.19 PIETERMARITZBURG – UMTATA

OUTBOUND ROUTE:

FROM CHURCH ST RANK NO. 3 INTO OLD MARKET ST, INTO HENRIETTA ST, RIGHT INTO JABU NDLOVU ST, LEFT INTO CHIEF ALBERT LUTHULI ST, INTO ALAN PATON ST, LEFT INTO ALEXANDRA RD, ONTO RICHMOND RD ONTO R56, N2 SOUTH BOUND, TO APPROVED TAXI RANK AT UMTATA.

INBOUND ROUTE:

FROM APPROVED TAXI RANK AT UMTATA ONTO N2 NORTH BOUND, ONTO R56 ONTO RICHMOND RD, INTO ALEXANDRA RD, LEFT INTO CAMPS DRIFT RD, RIGHT ONTO EDENDALE RD, RIGHT INTO CHURCH ST, RIGHT INTO WEST ST, LEFT INTO LANGALIBALELE ST, LEFT INTO RETIEF ST LEFT INTO CHURCH ST TO CHURCH ST RANK NO 3.

12.20 PIETERMARITZBURG – HARRISMITH

**OUTBOUND ROUTE:** 

FROM CHURCH ST RANK NO 1. ONTO CHURCH ST, RIGHT INTO WEST ST, RIGHT INTO VICTORIA RD, LEFT INTO CHATTERTON RD, INTO TOWN BUSH RD ONTO N3 NORTH BOUND, TO APPROVED TAXI RANK AT HARRISMITH.

NO PICK UP OF PASSENGERS AND RETURN TO PIETERMARITZBURG EMPTY.

INBOUND ROUTE:

FROM APPROVED TAXI RANK AT HARRISMITH (NO PICK UP OF PASSENGERS) ONTO N3 SOUTH BOUND ONTO OFF RAMP AT BHAMBATHA RD (GREYTOWN RD), INTO CHURCH ST, RIGHT INTO OTTO ST, LEFT INTO PIETERMARITZ ST, INTO PINE ST TO CHURCH ST RANK NO 1.



LGKZNG48-2019-MAR

**REGION: ALL** 

#### 12.21 PIETERMARITZBURG- JOHANNESBURG

**OUTBOUND ROUTE:** 

FROM CHURCH ST RANK NO 2 ONTO CHURCH ST, RIGHT INTO WEST ST, RIGHT INTO VICTORIA RD, LEFT INTO CHATTERTON RD, INTO TOWN BUSH RD ONTO N3 NORTH BOUND INTO M2 INTO RISSIK ST LEFT INTO JEPPE ST, RIGHT INTO SAUER ST, RIGHT INTO BREE ST, LEFT INTO WANDERERS ST TO WANDERERS STREET TAXI RANK IN JOHANNESBURG.

#### INBOUND ROUTE:

FROM WANDERERS TAXI RANK IN JOHANNESBURG ONTO N3 INTO BHAMBATHA RD INTO CHURCH ST, RIGHT INTO OTTO ST, LEFT INTO PIETERMARITZ ST, LEFT INTO PINE ST, TO CHURCH ST RANK NO 2

12.22 APPLICABLE TO ALL ROUTES - NO DROPPING OFF EN ROUTE UNLESS SCONDITIONS/RESTRICTIONS

PASSENGERS MAY BE PICKED UP AND/OR SET DOWN ONLY AT DESIGNATED TAXI RANK OR TAXI STOP, WHICH SHALL EXCLUDE BUS STOPS.

ENTRY OR RANKING ON PRIVATE PROPERTY IS NOT PERMITTED WITHOUT PERMISSION OF THE LANDLORD, A COPY OF WHICH MUST BE SUPPLIED TO THE BOARD BEFORE ISSUE OPERATING LICENSE.

WITHOUT HAVING ENTERED INTO AN AGREEMENT WITH OTHER OPERATORS ON A COMMON ROUTE, AS CONTEMPLATED BY SECTION 88 (2) (B) OF ACT 22 OF 2000, THE PICKING UP OR SETTING DOWN OF PASSENGERS ON SUCH ROUTE IS NOT PERMITTED. A COPY OF SUCH AGREEMENT MUST BE SUPPLIED TO THE BOARD.

AT RANKS, WHETHER ON -STREET OR OFF-STREET, ONLY THE TAXIS THAT CAN BE ACCOMMODATED IN THE DEMARCATED AREA MAY OCCUPY THE RANK, EXCESS VEHICLES MUST HOLD ELSEWHERE AT DESIGNATED HOLDING AREAS.

RANK PERMITS OR LETTERS OF AUTHORITY MUST BE PRODUCED IN RESPECT OF ALL RANKS IN MUNICIPAL ARREARS, IN PARTICULAR MAJOR TOWNS AND CITIES.

THE ALLOCATION OF ANY ROUTE OR PORTION OF A ROUTE IS SUBJECT TO THE CONDITION THAT IT HAS BEEN APPROVED AND ALLOCATED IN GOOD FAITH AND THAT SUCH ROUTE WILL BE INVALID SHOULD IT TRANSPIRE THAT THE ROUTE OR PORTION THEREOF WILL, OR HAS CAUSED CONFLICT DUE TO IT HAVING BEEN APPROVED BASED ON INCORRECT OR FALSE INFORMATION SUPPLIED TO THE BOARD OR AS A RESULT OF AN ERROR. IN SUCH INSTANCE THE OPERATING LICENSE MUST BE RETURNED TO THE BOARD FOR CORRECTION.

THE VEHICLE MUST BE COVERED BY MOTOR VEHICLE INSURANCE AS WELL AS PERSONAL LIABILITY INSURANCE.

PECIFIED.



LGKZNG48-2019-MAR

**REGION: ALL** 

**Application Number: APP0109554** 1)

3) Applicant: CE SHELEMBE ID NO. 6105150824085

Association: IMBALI 18,BB,& 14 TAXI ASSOCIATION

Existing Licence Holder: WB SHELEMBE

ID NO. 6603065866084

Gazette Number: LGKZNG48-2019-MAR 2)

4) **Applicant Address:** 1020 IMBALI **UNIT 14 PMB** 3201

6) **Existing Licence Holder Address:** 

1020 IMBALL **UNIT 14 PMB** 3201

Type of application: DECEASED TRANSFER AND NEW 7)

OPERATING LICENCE AND CONVERSION

9) Vehicle Type: MINIBUS TAXI 11) Region: UMGUNGUNDLOVU **Operating Licence Number:** 1252625

10) 1 X 9-16 (SEATED) + 0 (STANDING)

12.1

IMBALI 1&2 (VIA FJ. SITHOLE OR MTHOMBOTHI) TO SLATTER STREET PMB

MATHUNGA ROAD TERMINUS (KPE0002) SLATTER STREET TAXI TERMINAL(KPC0023).

FROM MATHUNGA, SINKWAZI, F. J. SITHOLE, SUTHERLAND, MOSES MABHIDA (EDENDALE),LONGMARKET, (LANGALIBALELE), RETIEF, PIETERMARITZ, SLATTER

OUTBOUND: SLATTER STREET TAXI TERMINAL (KPC0023) TO MATHUNGA ROAD TERMINAS (KPE0002)

FROM SLATTER STREET, PIETERMARITZ, PINE, MOSES MABHIDA EDENDALE, SUTHERLANDS, F.J.SITHOLE, SINKWAZI, MATHUNGA.

ALTERNATIVE ROUTE

INBOUND.

A. MATHUNGA, SINKWAZI, MBHELEBHELE,SIKALE,MTHOMBOTHI,SIBHUBHU, SURTHERLAND, NOSES MABHUDA (EDENDALE), LANGALIBALELE (LONGMARKET), RETIEF, PIETERMARITZ

A.1. PIETERMARITZ, WEST STREET BUS/TAXI STATION, WEST, LOOP, EDENDALE, SUTHERLAND, F.J.SITHOLE, SINKWAZI, MATHUNGA.

A.2. PIETERMARITZ, WEST STREET BUS/TAXI, STATION, WEST, BURGER, EDENDALE, SUTHERLAND, F.J.SITHOLE, SINKWAZI, MATHUNGA.

A.3. PIETERMARITZ, WEST STREET BUS/TAXI STATION, WEST, PRINCE ALFRED, CAMPDRIFT, EDENDALE, SUTHERLAND, F.J.SITHOLE, SINKWAZI, MATHUNGA.

B.1. PIETERMARITZ, WEST STREET BUS/TAXI STATION STATION, WEST, LOOP, EDENDALE, SUTHERLAND, SIBHUBHU, MTHOMBOTHI, SIKALE, MBHELEMBHELE, SINKWAZI, MATHUNGA.

B.2. PIETERMARITZ, WEST STREET BUS/TAXISTATION, WEST, BURGER, EDENDALE. SUTHERLAND, SIBHUBHU, MTHOMBOTHI, SIKALE, MBHELEMBHELE, SIKWAZI, MATHUNGA.

B.3. PIETERMARITZ, WEST STREETBUS/TAXI STATION, WEST, PRINCE ALFRED, CAMPDRIFT, EDENDALE, SUTHERLAND, SIBHUBHU, MTHOMBOTHI, SIKALE, MBHELEMBHELE, SNKWAZI, MATHUNGA.



LGKZNG48-2019-MAR

**REGION: ALL** 

#### 12.2 IMBALI UNIT BB TO SLATTER STREET PMB

FROM TAXI RANK AT UNIT BB ALONG N1 ROAD, INTO N10 ROAD, INTO WILLOWFONTEIN ROAD, INTO FJ SITHOLE ROAD, LEFT INTO SUTHERLAND ROAD, RIGHT INTO EDENDALE ROAD, RIGHT INTO LONGMARKET STREET, (JABU NDLOVU STREET), LEFT INTO RETIEF STREET, LEFT INTO PIETERMARITZ STREET TO DESTINATION AT SLATTER STREET TAXI RANK PIETERMARITZBURG.

#### RETURN.

FROM SLATTER STREET TAXI RANK INTO PIETERMARITZ STREET TO WEST STREET TAXI RANK, RIGHT INTO LOOP STREET, INTO EDENDALE ROAD, LEFT INTO SUTHERLAND, RIGHT INTO FJ SITHOLE INTO WILLOWFONTEIN ROAD TO N10 INTO TAXI RANK AT UNIT BB.

#### RESTRICTION

NO PICKING UP AND DROPPING OFF ON ROUTE BETWEEN UNIT BB AND RANK IN PIETERMARITZBURG CENTRAL.

#### 12.3 IMBALI UNIT 18 TO SLATTER STREET PMB

FROM RANK AT IMBALI UNIT 18 ALONG ROAD T3 INTO WILLOWFONTEIN ROAD FROM HERE SAME ROUTE AS ROUTE 1: FROM TAXI RANK AT UNIT BB ALONG N1 ROAD, INTO N10 ROAD, INTO WILLOWFONTEIN ROAD,INTO FJ SITHOLE ROAD, LEFT INTO SUTHERLAND ROAD, RIGHT INTO EDENDALE ROAD, RIGHT INTO LONGMARKET STREET, (JABU NDLOVU STREET), LEFT INTO RETIEF STREET, LEFT INTO PIETERMARITZ STREET TO SLATTER STREET RANK PIETERMARITZBURG.

#### RETURN

FROM SLATTER STREET RANK INTO PIETERMARITZ STREET TO WEST STREET RANK, INTO WEST STREET, RIGHT INTO LOOP STREET, INTO EDENDALE ROAD LEFT INTO SUTHERLAND, RIGHT INTO FJ SITHOLE INTO WILLOWFONTEIN ROAD INTO T3 TO RANK IN UNIT 18

#### RESTRICTION

SAME RESTRICTION AS IN ROUTE 1.

# MUNICIPAL NOTICES • MUNISIPALE KENNISGEWINGS

#### **MUNICIPAL NOTICE 34 OF 2019**

# NDWEDWE LOCAL MUNICIPALITY **UMASIPALA WASENDWEDWE**

#### NDWEDWE LOCAL MUNICIPALITY NOTICE CALLING FOR THE INSPECTION OF 2019-2024 GENERAL VALUATION ROLL

Notice is hereby given in terms of Section 49(1) (a)(i)(ii) read together with Section 78(2) of the Local Government Municipal Property Rates Act 2004 (Act No.6 of 2004), herein after referred to as the "Act", that the General Valuation Roll for the Financial years 2019 - 2024 is now open for public inspection at the Municipal Offices as listed till the 2nd of May 2019 during office hours. In addition the Valuation Roll is available on the Municipal website at www.ndwedwe,gov.za.

An invitation is hereby made in terms of Section 49 (1) (a) (ii), read with 78 (2) of the Act, that any owner of the property or other person who so desires should lodge an objection with the Municipal Manager in of any matter, including the category, reflected in or omitted from the valuation roll within the above mentioned period. Attention is specifically drawn to the fact that in terms of Section 50(2) of the Act an objection must be in relation to a specific individual property and not against the valuation roll as such. The forms for the lodging of objection are obtainable from the Finance offices of the Municipality in Ndwedwe or Municipal website www.ndwedwe.gov.za.

- Municipal website
- **Municipal Offices**
- **Municipal Library**
- Bhamshela and Sonkombo Thusong centres

The completed forms must be returned to the following address by hand: Ndwedwe Municipality, Lot 47-48, P100 Road, Ndwedwe Court house, Ndwedwe 4342, during office hours 07h30 - 16h00 Monday to Friday . Should you require any further information in this regard please do not hesitate to contact: Ms P.F. Mzimela or Mr CX Khoza on tel. (032) 532 5000/5013/5073 or by e-email: phindile.mzimela@ndwedwe.gov.za chris.khoza@ndwedwe.gov.za

NAME: MF HADEBE

#### DESIGNATION: ACTING MUNICIPAL MANAGER

Private Bag x 503 Ndwedwe, 4342 KwaZulu-Natal Republic of South Africa Tel: (032) 532 5000 (032) 532 5031

(032) 532 5032

E-mail: mm@ndwedwe.gov.za

4-11-18

#### **MUNICIPAL NOTICE 36 OF 2019**

# Inkosi Langalibalele LOCAL MUNICIPALITY – UMKHANDLU WENDAWO DEVELOPMENT PLANNING SERVICES

# **PUBLIC NOTICE**

APPOINTMENT OF MEMBERS TO THE INKOSI LANGALIBALELE LOCAL MUNICIPALITY
MUNICIPAL PLANNING TRIBUNAL IN TERMS OF SECTION 35(1) OF THE SPATIAL PLANNING
AND LAND USE MANAGEMENT ACT, 2013 (ACT NO. 16 OF 2013).

In terms of Section 35(1) of the Spatial Planning and Land Use Management Act, 2013 (Act No. 16 of 2013) ("the Act), the Inkosi Langalibalele Local Municipality has appointed the following persons as members of the Inkosi Langalibalele Local Municipality Municipal Planning Tribunal (MPT). In terms of Section 37(1) of "the Act", the term of office of the Members five (5) years from date of appointment.

#### Chairperson

 Mr W. Viljoen – Senior Manager: Social Economic Services from Uthukela District Municipality

## **Deputy Chairperson of MPT**

- 2. Mr S. Mazingisa- Manager Legal Services
- 3. Mr B.S Msimango IDP Manager
- 4. Mr P. Governder- Department of Rural Development and Land Reform Professional Planner
- Mr W.B Janse van Rensberg- Department of Rural Development and Land Reform Professional Planner

#### Other members of MPT

- 6. Mrs S. Zwane- General Manager: Technical Services
- 7. Miss N.Z Miya Town Planner
- Mr F. Shaik- Housing Manager.
- 9. Mr J.B Jacobs- Building Control officer
- 10. Mr N Gabela Building Inspector.
- 11. Mrs N. G Shezi- Civil Technician

P.S MKHIZE
MUNICIPAL MANAGER
INKOSI LANGALIBALELE LOCAL MUNICIPALITY

**NOTICE NO. 05/19** 

#### **MUNICIPAL NOTICE 37 OF 2019**

# **DANNHAUSER MUNICIPALITY (KZN 254)**

#### **MUNICIPALITY PUBLIC TRANSPORT BY-LAWS**

Be it enacted by the Council of the DANNHAUSER Municipality, in terms of Section 156 of the Republic of South Africa Act No. 108 of 1996, and approval of the member of the Executive Council responsible for Local Government in terms of Section 80 A of the National Road Act No. 93 of 1996, in the Province of KwaZulu-Natal, read with section 11 of the Local Government: Municipal Systems Act No. 32 2000, as follows:

INDEX	
CHAPTER 1: Definitions  1. Definitions	<b>3</b> 3
CHAPTER 2: TAXI METER CAB  2. Driver to take shortest route  3. Driver to keep engagement  4. Operation of taxi meter cab	<b>4</b> 4 3 3
CHAPTER 3: BUSES	5
<ul><li>5. Stopping places</li><li>6. Entering and alighting from a bus</li><li>7. Driver to stop at stopping places</li></ul>	5 5 5
CHAPTER 4: PERMIT FOR BUSES, TAXI METER CAB AND TAXI	6
<ul><li>8. Permits</li><li>9. Period of validity of a rank permit and token</li><li>10. Suspension of rank permit</li><li>11. Restictions relating to rank permit and token</li></ul>	6 7 7
CHAPTER 5: GENERAL  12. Parking of taxi meter cab, taxi, bus 13. Entering and alighting from taxi meter cab, taxi, bus 14. Stopping places 15. Engagement of passengers 16. Conveyance of filthy or diseased persons 17. Property left in taxi meter cab, taxi, bus 18. Queue marshal 19. Rank managers 20. Offence and penalities	7 7 8 8 8 8 9 9 10
CHAPTER 6: GENERAL PROVISIONS 21. Repeal of By-laws	10
22 Short title and commencement	10

#### **CHAPTER 1**

#### **DEFINITIONS**

# **Definitions**

1.(1) In this by-law, unless the context indicates otherwise, any word or expression defined in the Act shall bear the meaning so given to it.

"authorised official" means any official of the Council who has been authorised by it to administer, implement, and enforce the provisions of these by-law;

"bus rank " means any place designated or any area demarcated for the exclusive parking of busses;

"Bus stop" means any place or area designated or demarcated as a bus stop, by a road traffic sign, for the purposes of loading and off loading passengers;

"Chief Traffic Officer" means the person appointed as such by Council, or during his or her absence, the officer acting in that capacity and includes any employee of the Council actting under control of the Chief Traffic Officer;

"Council" means Dannhauser Municipality;

"Lift club: means any club of which every member shall, for no direct or indirect reward, have a turn to convey or cause to be conveyed by means of a motor car, the members of such a club or the persons designated by such members, to or from specified places for specified purpose;

"Medical Officer of Health" means a person appointed as such under section 22 or 25 of Health Act No 63 of 1977;

"notice" means a adequate notice in words or in sign, erected or posted in a prominent position;

"Parking bay" means any portion of public demarcated as a parking bay or parking place for the by a road traffic sign or marking; "Prescribe fee" means a fee determined by the Council by resolution In terms of section 10 G (7) (a) (ii) of the Local Council Government Transition Act No. 209 of 1993 or any applicable legislation.;

"Prescribe traffic" means the fares and changes prescribed by in any journey undertaken in a taxi or a bus;

"Public car park" means any land reserved as a park as indicated in the town planning maps of the Dannhauser Municipality.

"road carrier permit" means a public road permit issued in terms of the Road Traffic Transportation Act no 74 of 1977;

"Road Traffic Act" means the National Road Traffic Act No 93 of 1996 (as Amended);

"Taxi" means a public motor vehicle (pther than a public bus) used for the conveyance of passengers or of passengers and goods;

"Taxi meter cab" means a motor vehicle licensed to transport passengers in return for payment of a fare:

"Taximeter" means a devise used in taxis that automatically records the distance traveled and the fare payable;

"Taxi rank" means any place designated or area demarcated as a taxi rank or for the exclusive parking of taxis by a road traffic sign;

"Traffic offer" means the same as the meaning in the Road Traffic Act;

#### **CHAPTER 2**

## **TAXI METER CAB**

#### Driver to take shortest route

2. (1) A driver of any taxi cab must, while the taxi meter cab is hired, drive to the passenger's destination along the shortest route, unless another route is agreed on or directed by the passenger;

(2) A taxt meter cab driver must have a current map of the municipal area in his or her possession, which must be made available by the driver to a passenger on request.

# **Driver to keep engagement**

- 3. (1) A driver of any taxi meter cab must convey a passenger and his or her personal effects to the destination agreed upon between the passenger and driver;
  - (2) Should the driver of a taxi meter cab for any reason whatsoever, be unable to convey the passenger and the passenger's personal effects to the agreed destination, such driver must take all reasonable steps to arrange another taxi meter cab, or let the passenger arrange for the transport to get to his or her destination.

# Operation of taxi meter cab

- 4. (1) The driver of a taxi meter cab fitted with the taximeter must, as soon as the driver arrives at the point where his or her hiring commences and not sooner, set the taxi meter in motion, and must upon the termination of hiring immediately stop the taximeter from recording;
  - (2) Upon the occurrence of any stoppage not caused by traffic congestion or by the action or request of any passenger, the said driver must for the duration of such stoppage stop the taxi meter from recording..

#### **CHAPTER 3**

#### **BUSES**

# **Stopping Places**

5. No driver of a bus, as defined in the National Land Transition Act No. 22 of 2000, may stop the bus for the purpose of picking up or setting down any passenger, except at a stopping place designated by the Council.

# Entering and alighting from a bus

6. A prospective passenger of a bus, as defined in the National Trtansport Land Transition Act No. 22 of 2000, may only enter or alight from a bus at a stopping place designated by the Council.

# Driver to stop at stopping places

7. The driver of a motor vehicle engaged in a public passenger road transport service, which at the time is not carryingthe maximum number of passengers the vehicle is lawfully entitled to carry, must stop at any designated stopping place if a prospective passenger is waiting at such stopping place.

Printed by and obtainable from the Government Printer, Bosman Street, Private Bag X85, Pretoria, 0001. Contact Centre Tel: 012-748 6200. eMail: info.egazette@gpw.gov.za Publications: Tel: (012) 748 6053, 748 6061, 748 6065