

KwaZulu-Natal Province KwaZulu-Natal Provinsie Isifundazwe saKwaZulu-Natali

Provincial Gazette • Provinsiale Koerant • Igazethi Yesifundazwe

(Registered at the post office as a newspaper) • (As 'n nuusblad by die poskantoor geregistreer) (Irejistiwee njengephephandaba eposihhovisi)


PIETERMARITZBURG

Vol. 13

11 JULY 2019 11 JULIE 2019 11 KUNTULIKAZI 2019 No. 2099

Part 1 of 2

We all have the power to prevent AIDS



Prevention is the cure

AIDS HEWUNE

0800 012 322

DEPARTMENT OF HEALTH

N.B. The Government Printing Works will not be held responsible for the quality of "Hard Copies" or "Electronic Files" submitted for publication purposes





IMPORTANT NOTICE OF OFFICE RELOCATION

GOVERNMENT PRINTING WORKS PUBLICATIONS SECTION

Dear valued customer,

We would like to inform you that with effect from the 1st of August 2019, the Publications Section will be relocating to a new facility at the corner of **Sophie de Bruyn** and **Visagie Street**, **Pretoria**. The main telephone and facsimile numbers as well as the e-mail address for the Publications Section will remain unchanged.

Our New Address: 88 Visagie Street Pretoria 0001

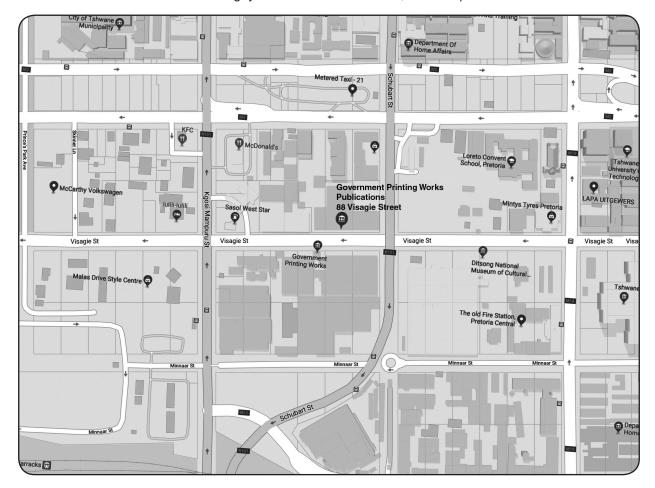
Should you encounter any difficulties in contacting us via our landlines during the relocation period, please contact:

Ms Maureen Toka

Assistant Director: Publications

Cell: 082 859 4910 Tel: 012 748-6066

We look forward to continue serving you at our new address, see map below for our new location.



IMPORTANT NOTICE:

THE GOVERNMENT PRINTING WORKS WILL NOT BE HELD RESPONSIBLE FOR ANY ERRORS THAT MIGHT OCCUR DUE TO THE SUBMISSION OF INCOMPLETE / INCORRECT / ILLEGIBLE COPY.

No future queries will be handled in connection with the above.

CONTENTS

		Gazette	Page
		No.	No.
	GENERAL NOTICES • ALGEMENE KENNISGEWINGS		
34	Promotion of Administrative Justice Act, 2000 (Act No.3 of 2000): Approval of Relocation of Businesses to other premises in terms of section 44 (1) of the KwaZulu-Natal Gaming and Betting Act (8/2010), as amended	2099	12
34	Promotion of Administrative Justice Act, 2000 (Act No.3 of 2000): Verwydering en Verhouding van Primêre Weddery Besigheid aan ander premies in terme van artikel 44 (1) van die KwaZulu-Natal Dobbelary en Weddery Wet (8/2010)	2099	14
	PROVINCIAL NOTICES • PROVINSIALE KENNISGEWINGS		
92	KwaZulu-Natal Land Administration and Immovable Asset Management Act, 2014 (Act No. 2 of 2014): The Farm Markhill No. 14845, Registration Division FS	2099	18
93	KwaZulu-Natal Land Administration and Immovable Asset Management Act, 2014 (Act No. 2 of 2014),: Portion 19 of the Farm Lindley No. 16093, Registration Division FT		19
94 27	Kwa-Zulu Natal Administration and Immovable Asset Management Act (2/2014): Erf 338, Springfield	2099 2099	20 21
	MUNICIPAL NOTICES • MUNISIPALE KENNISGEWINGS		
86	Umhlabuyalingana Municipality: Final Municipal Tariffs 2019/20	2099	159
87	Local Government: Municipal Property Rates Act, 2004: Umhlabuyalingana Local Municipality Rates By- Laws, Final 2019-2020	2099	163
89	Local Government: Municipal Property Rates Act (6/2004): Dannhauser Municipality: Resolution levying property rates for the financial year 1 July 2019 to 30 June 2020	2099	168
90	Local Government: Municipal Property Rates Act (6/2004): Mtubatuba Local Municiplaity Property Rates By- Law; and resolution levying property rates for the financial year 1 July 2019 to 30 June 2020	2099	170

Closing times for ORDINARY WEEKLY 2010

The closing time is **15:00** sharp on the following days:

- > 24 December 2018, Thursday for the issue of Thursday 03 January 2019
- 03 January, Thursday for the issue of Thursday 10 January 2019
- ➤ 10 January, Thursday for the issue of Thursday 17 January 2019
- ➤ 17 January, Thursday for the issue of Thursday 24 January 2019
- 24 January, Thursday for the issue of Thursday 31 January 2019
- ➤ 31 January, Thursday for the issue of Thursday 07 February 2019
- > 07 February, Thursday for the issue of Thursday 14 February 2019
- ➤ 14 February, Thursday for the issue of Thursday 21 February 2019
- 21 February, Thursday for the issue of Thursday 28 February 2019
- > 28 February, Thursday for the issue of Thursday 07 March 2019
- > 07 March, Thursday for the issue of Thursday 14 March 2019
- ➤ 14 March, Thursday for the issue of Thursday 21 March 2019
- > 20 March, Wednesday for the issue of Thursday 28 March 2019
- 28 March, Tuesday for the issue of Thursday 04 April 2019
- 04 April, Thursday for the issue of Thursday 11 April 2019
- ➤ 11 April, Thursday for the issue of Thursday 18 April 2019
- ➤ 16 April, Tuesday for the issue of Thursday 25 April 2019
- > 24 April, Wednesday for the issue of Thursday 02 May 2019
- > 02 May, Thursday for the issue of Thursday 09 May 2019
- > 09 May, Thursday for the issue of Thursday 16 May 2019
- ➤ 16 May, Thursday for the issue of Thursday 23 May 2019
- > 23 May, Thursday for the issue of Thursday 30 May 2019
- > 30 May, Thursday for the issue of Thursday 06 June 2019
- > 06 June, Wednesday for the issue of Thursday 13 June 2019
- ➤ 12 June, Wednesday for the issue of Thursday 20 June 2019
- > 20 June, Thursday for the issue of Thursday 27 June 2019
- > 27 June, Thursday for the issue of Thursday 04 July 2019
- > 04 July, Thursday for the issue of Thursday 11 July 2019
- > 11 July, Thursday for the issue of Thursday 18 July 2019
- ➤ 18 July, Thursday for the issue of Thursday 25 July 2019
- > 25 July, Thursday for the issue of Thursday 01 August 2019
- > 01 August, Friday for the issue of Thursday 08 August 2019
- > 07 August, Wednesday for the issue of Thursday 15 August 2019
- ➤ 15 August, Thursday for the issue of Thursday 22 August 2019
- 22 August, Thursday for the issue of Thursday 29 August 2019
- ➤ 29 August, Thursday for the issue of Thursday 05 September 2019
- ➤ 05 September, Thursday for the issue of Thursday 12 September 2019
- ➤ 12 September, Thursday for the issue of Thursday 19 September 2019
- ➤ 18 September, Wednesday for the issue of Thursday 26 September 2019
- 26 September, Thursday for the issue of Thursday 03 October 2019
- 03 October, Thursday for the issue of Thursday 10 October 2019
 10 October, Thursday for the issue of Thursday 17 October 2019
- ➤ 17 October, Thursday for the issue of Thursday 24 October 2019
- 24 October, Thursday for the issue of Thursday 31 October 2019
- ➤ 31 October, Thursday for the issue of Thursday 07 November 2019
- ➤ 07 November, Thursday for the issue of Thursday 14 November 2019
- ➤ 14 November, Thursday for the issue of Thursday 21 November 2019
- > 21 November, Thursday for the issue of Thursday 28 November 2019
- ➤ 28 November, Thursday for the issue of Thursday 05 December 2019
- ➤ 05 December, Thursday for the issue of Thursday 12 December 2019
- 11 December, Wednesday for the issue of Thursday 19 December 2019
 18 December, Wednesday for the issue of Thursday 26 December 2019

LIST OF TARIFF RATES

FOR PUBLICATION OF NOTICES

COMMENCEMENT: 1 APRIL 2018

NATIONAL AND PROVINCIAL

Notice sizes for National, Provincial & Tender gazettes 1/4, 2/4, 3/4, 4/4 per page. Notices submitted will be charged at R1008.80 per full page, pro-rated based on the above categories.

Pricing for National, Provincial - Variable Priced Notices				
Notice Type	Page Space	New Price (R)		
Ordinary National, Provincial	1/4 - Quarter Page	252.20		
Ordinary National, Provincial	2/4 - Half Page	504.40		
Ordinary National, Provincial	3/4 - Three Quarter Page	756.60		
Ordinary National, Provincial	4/4 - Full Page	1008.80		

EXTRA-ORDINARY

All Extra-ordinary National and Provincial gazette notices are non-standard notices and attract a variable price based on the number of pages submitted.

The pricing structure for National and Provincial notices which are submitted as **Extra ordinary submissions** will be charged at R3026.32 per page.

The **Government Printing Works** (**GPW**) has established rules for submitting notices in line with its electronic notice processing system, which requires the use of electronic *Adobe* Forms. Please ensure that you adhere to these guidelines when completing and submitting your notice submission.

CLOSING TIMES FOR ACCEPTANCE OF NOTICES

- 1. The Government Gazette and Government Tender Bulletin are weekly publications that are published on Fridays and the closing time for the acceptance of notices is strictly applied according to the scheduled time for each gazette.
- 2. Please refer to the Submission Notice Deadline schedule in the table below. This schedule is also published online on the Government Printing works website www.gpwonline.co.za

All re-submissions will be subject to the standard cut-off times. All notices received after the closing time will be rejected.

Government Gazette Type	Publication Frequency	Publication Date	Submission Deadline	Cancellations Deadline
National Gazette	Weekly	Friday	Friday 15h00 for next Friday	Tuesday, 15h00 - 3 working days prior to publication
Regulation Gazette	Weekly	Friday	Friday 15h00 for next Friday	Tuesday, 15h00 - 3 working days prior to publication
Petrol Price Gazette	Monthly	Tuesday before 1st Wednesday of the month	One day before publication	1 working day prior to publication
Road Carrier Permits	Weekly	Friday	Thursday 15h00 for next Friday	3 working days prior to publication
Unclaimed Monies (Justice, Labour or Lawyers)	January / September 2 per year	Last Friday	One week before publication	3 working days prior to publication
Parliament (Acts, White Paper, Green Paper)	As required	Any day of the week	None	3 working days prior to publication
Manuals	Bi- Monthly	2nd and last Thursday of the month	One week before publication	3 working days prior to publication
State of Budget (National Treasury)	Monthly	30th or last Friday of the month	One week before publication	3 working days prior to publication
Extraordinary Gazettes	As required	Any day of the week	Before 10h00 on publication date	Before 10h00 on publication date
Legal Gazettes A, B and C	Weekly	Friday	One week before publication	Tuesday, 15h00 - 3 working days prior to publication
Tender Bulletin	Weekly	Friday	Friday 15h00 for next Friday	Tuesday, 15h00 - 3 working days prior to publication
Gauteng	Weekly	Wednesday	Two weeks before publication	3 days after submission deadline
Eastern Cape	Weekly	Monday	One week before publication	3 working days prior to publication
Northern Cape	Weekly	Monday	One week before publication	3 working days prior to publication
North West	Weekly	Tuesday	One week before publication	3 working days prior to publication
KwaZulu-Natal	Weekly	Thursday	One week before publication	3 working days prior to publication
Limpopo	Weekly	Friday	One week before publication	3 working days prior to publication
Mpumalanga	Weekly	Friday	One week before publication	3 working days prior to publication

Government Gazette Type	Publication Frequency	Publication Date	Submission Deadline	Cancellations Deadline
Gauteng Liquor License Gazette	Monthly	Wednesday before the First Friday of the month	Two weeks before publication	3 working days after submission deadline
Northern Cape Liquor License Gazette	Monthly	First Friday of the month	Two weeks before publication	3 working days after submission deadline
National Liquor License Gazette	Monthly	First Friday of the month	Two weeks before publication	3 working days after submission deadline
Mpumalanga Liquor License Gazette	Bi-Monthly	Second & Fourth Friday	One week before publication	3 working days prior to publication

EXTRAORDINARY GAZETTES

3. Extraordinary Gazettes can have only one publication date. If multiple publications of an Extraordinary Gazette are required, a separate Z95/Z95Prov Adobe Forms for each publication date must be submitted.

Notice Submission Process

- 4. Download the latest *Adobe* form, for the relevant notice to be placed, from the **Government Printing Works** website <u>www.gpwonline.co.za</u>.
- 5. The *Adobe* form needs to be completed electronically using *Adobe Acrobat / Acrobat Reader*. Only electronically completed *Adobe* forms will be accepted. No printed, handwritten and/or scanned *Adobe* forms will be accepted.
- 6. The completed electronic *Adobe* form has to be submitted via email to submit.egazette@gpw.gov.za. The form needs to be submitted in its original electronic *Adobe* format to enable the system to extract the completed information from the form for placement in the publication.
- 7. Every notice submitted **must** be accompanied by an official **GPW** quotation. This must be obtained from the *eGazette* Contact Centre.
- 8. Each notice submission should be sent as a single email. The email **must** contain **all documentation relating to a particular notice submission**.
 - 8.1. Each of the following documents must be attached to the email as a separate attachment:
 - 8.1.1. An electronically completed *Adobe* form, specific to the type of notice that is to be placed.
 - 8.1.1.1. For National *Government Gazette* or *Provincial Gazette* notices, the notices must be accompanied by an electronic Z95 or Z95Prov *Adobe* form
 - 8.1.1.2. The notice content (body copy) **MUST** be a separate attachment.
 - 8.1.2. A copy of the official **Government Printing Works** quotation you received for your notice. (*Please see Quotation section below for further details*)
 - 8.1.3. A valid and legible Proof of Payment / Purchase Order: **Government Printing Works** account customer must include a copy of their Purchase Order. **Non-Government Printing Works** account customer needs to submit the proof of payment for the notice
 - 8.1.4. Where separate notice content is applicable (Z95, Z95 Prov and TForm 3, it should **also** be attached as a separate attachment. (*Please see the Copy Section below, for the specifications*).
 - 8.1.5. Any additional notice information if applicable.

- 9. The electronic *Adobe* form will be taken as the primary source for the notice information to be published. Instructions that are on the email body or covering letter that contradicts the notice form content will not be considered. The information submitted on the electronic *Adobe* form will be published as-is.
- To avoid duplicated publication of the same notice and double billing, Please submit your notice ONLY ONCE.
- 11. Notices brought to **GPW** by "walk-in" customers on electronic media can only be submitted in *Adobe* electronic form format. All "walk-in" customers with notices that are not on electronic *Adobe* forms will be routed to the Contact Centre where they will be assisted to complete the forms in the required format.
- 12. Should a customer submit a bulk submission of hard copy notices delivered by a messenger on behalf of any organisation e.g. newspaper publisher, the messenger will be referred back to the sender as the submission does not adhere to the submission rules.

QUOTATIONS

- 13. Quotations are valid until the next tariff change.
 - 13.1. Take note: GPW's annual tariff increase takes place on 1 April therefore any quotations issued, accepted and submitted for publication up to 31 March will keep the old tariff. For notices to be published from 1 April, a quotation must be obtained from GPW with the new tariffs. Where a tariff increase is implemented during the year, GPW endeavours to provide customers with 30 days' notice of such changes.
- 14. Each quotation has a unique number.
- 15. Form Content notices must be emailed to the eGazette Contact Centre for a quotation.
 - 15.1. The *Adobe* form supplied is uploaded by the Contact Centre Agent and the system automatically calculates the cost of your notice based on the layout/format of the content supplied.
 - 15.2. It is critical that these *Adobe* Forms are completed correctly and adhere to the guidelines as stipulated by **GPW**.

16. APPLICABLE ONLY TO GPW ACCOUNT HOLDERS:

- 16.1. GPW Account Customers must provide a valid GPW account number to obtain a quotation.
- 16.2. Accounts for GPW account customers must be active with sufficient credit to transact with GPW to submit notices.
 - 16.2.1. If you are unsure about or need to resolve the status of your account, please contact the GPW Finance Department prior to submitting your notices. (If the account status is not resolved prior to submission of your notice, the notice will be failed during the process).

17. APPLICABLE ONLY TO CASH CUSTOMERS:

- 17.1. Cash customers doing **bulk payments** must use a **single email address** in order to use the **same proof of payment** for submitting multiple notices.
- 18. The responsibility lies with you, the customer, to ensure that the payment made for your notice(s) to be published is sufficient to cover the cost of the notice(s).
- 19. Each quotation will be associated with one proof of payment / purchase order / cash receipt.
 - 19.1. This means that the quotation number can only be used once to make a payment.

COPY (SEPARATE NOTICE CONTENT DOCUMENT)

- 20. Where the copy is part of a separate attachment document for Z95, Z95Prov and TForm03
 - 20.1. Copy of notices must be supplied in a separate document and may not constitute part of any covering letter, purchase order, proof of payment or other attached documents.

The content document should contain only one notice. (You may include the different translations of the same notice in the same document).

20.2. The notice should be set on an A4 page, with margins and fonts set as follows:

Page size = A4 Portrait with page margins: Top = 40mm, LH/RH = 16mm, Bottom = 40mm; Use font size: Arial or Helvetica 10pt with 11pt line spacing;

Page size = A4 Landscape with page margins: Top = 16mm, LH/RH = 40mm, Bottom = 16mm; Use font size: Arial or Helvetica 10pt with 11pt line spacing;

CANCELLATIONS

- 21. Cancellation of notice submissions are accepted by **GPW** according to the deadlines stated in the table above in point 2. Non-compliance to these deadlines will result in your request being failed. Please pay special attention to the different deadlines for each gazette. Please note that any notices cancelled after the cancellation deadline will be published and charged at full cost.
- 22. Requests for cancellation must be sent by the original sender of the notice and must accompanied by the relevant notice reference number (N-) in the email body.

AMENDMENTS TO NOTICES

23. With effect from 01 October 2015, **GPW** will not longer accept amendments to notices. The cancellation process will need to be followed according to the deadline and a new notice submitted thereafter for the next available publication date.

REJECTIONS

- 24. All notices not meeting the submission rules will be rejected to the customer to be corrected and resubmitted. Assistance will be available through the Contact Centre should help be required when completing the forms. (012-748 6200 or email info.egazette@gpw.gov.za). Reasons for rejections include the following:
 - 24.1. Incorrectly completed forms and notices submitted in the wrong format, will be rejected.
 - 24.2. Any notice submissions not on the correct Adobe electronic form, will be rejected.
 - 24.3. Any notice submissions not accompanied by the proof of payment / purchase order will be rejected and the notice will not be processed.
 - 24.4. Any submissions or re-submissions that miss the submission cut-off times will be rejected to the customer. The Notice needs to be re-submitted with a new publication date.

APPROVAL OF NOTICES

- 25. Any notices other than legal notices are subject to the approval of the Government Printer, who may refuse acceptance or further publication of any notice.
- 26. No amendments will be accepted in respect to separate notice content that was sent with a Z95 or Z95Prov notice submissions. The copy of notice in layout format (previously known as proof-out) is only provided where requested, for Advertiser to see the notice in final Gazette layout. Should they find that the information submitted was incorrect, they should request for a notice cancellation and resubmit the corrected notice, subject to standard submission deadlines. The cancellation is also subject to the stages in the publishing process, i.e. If cancellation is received when production (printing process) has commenced, then the notice cannot be cancelled.

GOVERNMENT PRINTER INDEMNIFIED AGAINST LIABILITY

- 27. The Government Printer will assume no liability in respect of—
 - 27.1. any delay in the publication of a notice or publication of such notice on any date other than that stipulated by the advertiser;
 - 27.2. erroneous classification of a notice, or the placement of such notice in any section or under any heading other than the section or heading stipulated by the advertiser;
 - 27.3. any editing, revision, omission, typographical errors or errors resulting from faint or indistinct copy.

LIABILITY OF ADVERTISER

28. Advertisers will be held liable for any compensation and costs arising from any action which may be instituted against the Government Printer in consequence of the publication of any notice.

CUSTOMER INQUIRIES

Many of our customers request immediate feedback/confirmation of notice placement in the gazette from our Contact Centre once they have submitted their notice – While **GPW** deems it one of their highest priorities and responsibilities to provide customers with this requested feedback and the best service at all times, we are only able to do so once we have started processing your notice submission.

GPW has a 2-working day turnaround time for processing notices received according to the business rules and deadline submissions.

Please keep this in mind when making inquiries about your notice submission at the Contact Centre.

- 29. Requests for information, quotations and inquiries must be sent to the Contact Centre ONLY.
- Requests for Quotations (RFQs) should be received by the Contact Centre at least 2 working days before the submission deadline for that specific publication.

PAYMENT OF COST

- 31. The Request for Quotation for placement of the notice should be sent to the Gazette Contact Centre as indicated above, prior to submission of notice for advertising.
- 32. Payment should then be made, or Purchase Order prepared based on the received quotation, prior to the submission of the notice for advertising as these documents i.e. proof of payment or Purchase order will be required as part of the notice submission, as indicated earlier.
- 33. Every proof of payment must have a valid **GPW** quotation number as a reference on the proof of payment document.
- 34. Where there is any doubt about the cost of publication of a notice, and in the case of copy, an enquiry, accompanied by the relevant copy, should be addressed to the Gazette Contact Centre, **Government Printing Works**, Private Bag X85, Pretoria, 0001 email: info.egazette@gpw.gov.za before publication.
- 35. Overpayment resulting from miscalculation on the part of the advertiser of the cost of publication of a notice will not be refunded, unless the advertiser furnishes adequate reasons why such miscalculation occurred. In the event of underpayments, the difference will be recovered from the advertiser, and future notice(s) will not be published until such time as the full cost of such publication has been duly paid in cash or electronic funds transfer into the **Government Printing Works** banking account.
- 36. In the event of a notice being cancelled, a refund will be made only if no cost regarding the placing of the notice has been incurred by the **Government Printing Works**.
- 37. The **Government Printing Works** reserves the right to levy an additional charge in cases where notices, the cost of which has been calculated in accordance with the List of Fixed Tariff Rates, are subsequently found to be excessively lengthy or to contain overmuch or complicated tabulation.

Proof of publication

- 38. Copies of any of the *Government Gazette* or *Provincial Gazette* can be downloaded from the **Government Printing Works** website www.gpwonline.co.za free of charge, should a proof of publication be required.
- 39. Printed copies may be ordered from the Publications department at the ruling price. The **Government Printing Works** will assume no liability for any failure to post or for any delay in despatching of such *Government Gazette*(s)

GOVERNMENT PRINTING WORKS CONTACT INFORMATION

Physical Address:Postal Address:GPW Banking Details:Government Printing WorksPrivate Bag X85Bank: ABSA Bosman Street149 Bosman StreetPretoriaAccount No.: 405 7114 016Pretoria0001Branch Code: 632-005

For Gazette and Notice submissions: Gazette Submissions: E-mail: submit.egazette@gpw.gov.za
For queries and quotations, contact: Gazette Contact Centre: E-mail: info.egazette@gpw.gov.za

Tel: 012-748 6200

Contact person for subscribers: Mrs M. Toka: E-mail: subscriptions@gpw.gov.za

Tel: 012-748-6066 / 6060 / 6058

Fax: 012-323-9574

GENERAL NOTICES • ALGEMENE KENNISGEWINGS

NOTICE 34 OF 2019



NOTICE OF APPLICATIONS RECEIVED

1. APPROVAL OF RELOCATION OF BUSINESSES TO OTHER PREMISES IN TERMS OF SECTION 44 (1) OF THE KWAZULU-NATAL GAMING AND BETTING ACT NO. 08 OF 2010, AS AMENDED

In terms of sections 4(1) (b) and 4(3), read with section 4(4) of the Promotion of Administrative Justice Act, 2000 (Act No.3 of 2000) as amended, notice is hereby given of an application received in terms of Sections 44 (1) and 120 (1) of the KwaZulu-Natal Gaming and Betting Act, 2010 (Act No.8 of 2010), as amended, for the relocation of the below mentioned primary betting businesses, the full particulars of the applicants are set out in the table below:

#	APPLICANT	TYPE OF LICENCE	CURRENT LOCATION OF PREMISES	PROPOSED LOCATION OF PREMISES
1	Robin Michael and Louise Sinclair trading as Gateway Tattersalls	Bookmaker	1 st Floor Stonebridge Sports Centre, 9-21 Shortbridge Place, Stonebridge, Phoenix	72-78 Joe Slovo Street Durban
2	Scorebet Durban (Pty) Ltd	Bookmaker	72 Field Street, Entrance 1 st and 2 nd Floors, Durban	Shop 10, Dube Village Mall, Ikhathazo Way, Inanda

2. Public inspection of the application

The above mentioned applications will, subject to any ruling by the Board to the contrary in accordance with the provisions of section 34 of the KwaZulu-Natal Gaming and Betting Act, 2010 (Act No. 08 of 2010), as amended, read with Regulation 14, be open for public inspection at the offices of the Board at the addresses mentioned below for the period 11 July 2019 to 22 August 2019.

KwaZulu-Natal Gaming & Betting Board 1 George McFarlane Drive Redlands Estate Wembley PIETERMARITZBURG, 3201

Or

KwaZulu-Natal Gaming & Betting Board 22 Dorothy Nyembe Road 18th Floor Marine Building Durban 4000

3. Invitation to Lodge Representations

Interested persons are hereby invited to lodge any representations in respect of any of the applications by **no** later than **16:00** on **22 August 2019**. Representations should be in writing and must contain at least the following information:

- (a) The name of the applicant to whom the representations relate
- (b) The ground(s) on which representations are made.
- (c) The name, address telephone number of the person submitting the representations.
- (d) An indication as to whether or not the person making the representations wishes to make oral representations when the Board hears the application.

Any representations that do not contain all of the information referred to in paragraph 3 above, will be deemed not to have been lodged with the Board and will not be considered by the Board.

Representations should be addressed to: The Chief Executive Officer KwaZulu-Natal Gaming and Betting Board Private Bag X9102 PIETERMARITZBURG 3200

Or faxed to: (033) 342 7853.

KENNISGEWING 34 VAN 2019



KENNISGEWING VAN AANSOEKE ONTVANG

4. VERWYDERING EN VERHOUDING VAN PRIMÊRE WEDDERY BESIGHEID AAN ANDER PREMIES IN TERME VAN ARTIKEL 44 (1) VAN DIE KWAZULU-NATAL DOBBELARY EN WEDDERY WET NO. 08 VAN 2010

Ingevolge van artikel 4(1) (b) en 4(3), saamgelees met artikel 4(4) van die Promotion of Administrative Justice Act, 2000 (Act No.3 of 2000) kennisgewing word hiermee gegee van die aansoek ontvang ingevolge artikels 44 (1) en 120 (1) van die KwaZulu-Natal Dobbelary en Weddery Wet, 2010 (Wet No 8 van 2010), vir die hervestiging van die onderstaande primêre weddery besigheid, die volledige besonderhede van die aansoekers word in die tabel hieronder uiteengesit:

#	AANSOEKER	DIE SOORT VAN LISENSIE	HUIDIGE ADRES	VOORGESTELDE ADRES
1	Robin Michael and Louise Sinclair trading as Gateway Tattersalls	Bookmaker	1 st Floor Stonebridge Sports Centre, 9-21 Shortbridge Place, Stonebridge, Phoenix	72-78 Joe Slovo Street Durban
2	Scorebet Durban (Pty) Ltd	Bookmaker	72 Field Street, Entrance 1st and 2nd Floors, Durban	Shop 10, Dube Village Mall, Ikhathazo Way, Inanda

3. Openbare inspeksie van aansoeke

Die aansoek lê, behoudens enige teenstrydige reëling deur die raad in ooreenstemming met die bepalings van artikel 34 van die KwaZulu-Natal Dobbelary en Weddery Wet, 2010 (Wet No. 08 van 2010), gelees met Regulasie 14, vir openbare inspeksie ter insae by die kantoor van die Raad by die ondergemelde adres vir die tydperk van 11 Julie 2019 tot 22 Augustus 2019.

KwaZulu-Natal Dobbelary en Weddery Raad 1 George McFarlane Drive Redlands Estate Wembley PIETERMARITZBURG, 3201 Of

KwaZulu-Natal Dobbelary en Weddery Raad 22 Dorothy Nyembe Street 18th Floor, Marine Building Durban 4300

4. Uitnodiging om vertoë te rig

Belanghebbende persone word hierby uitgenooi om enige vertoë ten opsigte van die aansoeker te rig teen nie later as 16:00 op 22 Augustus 2019. Vertoë moet skriftelik geskied en moet minstens die volgende inligting bevat:

- (a) Die name van die aansoeker waarop die vertoë betrekking het;
- (b) Die grond(e) waarop die vertoë berus;
- (c) Die naam, adres en telefoonnommer van die persoon wat die vertoë rig en
- (d) 'n Aanduiding of die persoon wat die vertoë rig ook mondelikse vertoë wil rig, aldan nie, wanneer die raad die aansoek aanhoor.

Enige vertoë wat nie al die besonderhede bevat wat in paragraaf 3 vermeld word nie, sal geag word nie by die raad ingedien te wees nie en sal nie deur die raad oorweeg word nie.

Vertoë moet gerig word aan: Die Hoof- Uitvoerende Beampte KwaZulu-Natal Dobbelary en Weddery Raad Private sak 9102 Pietermaritzburg 3200

Of per faks gestuur word na: (033) 342 7853



ISAZISO NGOKWEZICELO EZAMUKELIWE

1. UKUSHINTSHWA KWENDAWO YOKUSEBENZELA

Ngokwesigaba 4(1)(b) no 4(3), sifundwa nesigaba 4(4) ngaphansi koMthetho oKhuthaza Ukwaziswa koMphakathi (uMthetho No. 3 ka 2000), nangokwe sigaba 44(1) kanye nesigaba 120(1) ngaphansi koMthetho wezokuGembula waKwaZulu-Natali, (uMthetho No. 08 ka 2010), kunye nesichibiyelo sawo, ngalokhu lapha kunikezwa isaziso ngezicelo zokushintshwa kwendawo yokugembula. Ngenzansi kubalulwe amagama ezinkampani ezifake izicelo kanye namakheli wazo:

#	UMFAKISICELO	UHLOBO LWELAYISENSI	INDAWO YOKUSEBENZELA YAMANJE	INDAWO OKUZOTHUTHELWA KUYONA
1	Robin Michael and Louise Sinclair trading as Gateway Tattersalls	Bookmaker	1 st Floor Stonebridge Sports Centre, 9-21 Shortbridge Place, Stonebridge, Phoenix	72-78 Joe Slovo Street Durban
2	Scorebet Durban (Pty) Ltd	Bookmaker	72 Field Street, Entrance 1st and 2nd Floors, Durban	Shop 10, Dube Village Mall, Ikhathazo Way, Inanda

2. Ukuhlolwa kwesicelo ngumphakathi

Lesi sicelo esibalulwe ngenhla, kuye ngokuhambisana nanoma yisiphi isinqumo seBhodi esiphikisayo ngokwezinhlinzeko zesigaba 34 soMthetho wezokuGembula waKwaZulu-Natali ka2010 (uMthetho No. 08 ka 2010), kunye nezichibiyelo zawo, ufundwe kanye Nomthethonqubo 14, isicelo sizokwazi ukubonwa ngumphakathi emahhovisi eBhodi kuleli kheli elibhalwe ngezansi esikhathini esisukela kumhlaka 11 Ntulikazi 2019 kuyakumhlaka 22 Ncwaba 2019.

iBhodi YokuGembula NokuBheja YaKwa-Zulu Natal KwaZulu-Natal Gaming & Betting Board Ku 1 George McFarlane Drive Redlands Estate Wembley ePIETERMARITZBURG, 3201

Noma ku

iBhodi YokuGembula NokuBheja YaKwa-Zulu Natal Ku 22 Dorothy Nyembe Street Esitezini 18 Esakhiweni iMarine eThekwini 4000

4. Isimemo sokwenza izethulo

Abantu abanentshisekelo bayamenywa ukuba benze izethulo kungakadluli **22 Ncwaba 2019** ngaphambi **kwehora lesine ntambama**. Izethulo kufanele zibhalwe futhi zibe nalemininingwane elandelayo:

- (a) Igama lomfakisicelo izethulo eziqondene naye;
- (b) Izizathu izethulo ezenziwa ngaphansi kwazo;
- (c) Igama, ikheli kanye nenombolo yocingo yomuntu oletha izethulo; kanye;
- (d) Nokubalula ukuthi umuntu owenza izethulo ufisa ukwenza izethulo ngomlomo uma iBhodi isilalela isicelo.

Noma iziphi izethulo ezingaluqukethe lonke lolu lwazi olubalulwe endimeni 3 ngenhla zizothathwa ngokuthi azikaze zethulwe kwiBhodi futhi iBhodi angeke izicubungule.

Izethulo kufanele zithunyelwe ku:

The Chief Executive Officer
KwaZulu-Natal Gaming and Betting Board
Private Bag X9102
PIETERMARITZBURG
3200

Noma zithunyelwe ngesikhahlamezi kule nombolo: (033) 342 7853

Provincial Notices • Provinsiale Kennisgewings

PROVINCIAL NOTICE 92 OF 2019

KWAZULU-NATAL LAND ADMINISTRATION AND IMMOVABLE ASSET MANAGEMENT ACT, 2014 (ACT No. 2 OF 2014)

NOTICE IN TERMS OF SECTION 5 (3) OF THE KWAZULU-NATAL LAND ADMINISTRATION AND IMMOVABLE ASSET MANAGEMENT ACT, 2014 (ACT NO. 2 OF 2014)

In terms of Section 5 (2) of the KwaZulu-Natal Land Administration and Immovable Asset Management Act, 2014 (Act No. 2 of 2014), I Mr RR Pillay, Member of the Executive Council for Human Settlements and Public Works of the KwaZulu-Natal Provincial Government hereby give notice that I intend disposing the below mentioned property to the Batlokoa Tribal Authority by way of donation for a tourism development project for community upliftment

1. Property description: The Farm Markhill No. 14845, registration division FS

2. Street Address: Not Available

3. Extent: 55.0859 HA

4. Title Deed: T32908/2018

5. Applicable rights over property: None

6. Current Zoning: Agricultural

7. Magisterial District: Dr Nkosazana Dlamini-Zuma Local Municipality KZN 436

8. Current usage: Vacant Land

9. Improvements: Vacant Land

Written representations with regard to the proposed disposal can be made, within thirty (30) days of the publication of this notice to the Head: Public Works (KwaZulu-Natal) at the address hereunder for consideration

Contact details

Head: Public Works KZN

191 Prince Alfred Street Enquiries person: Mr Al Cassim

Private Bag X 9041 Tel. No.: (033) 260 4204

Pietermaritzburg Fax. No.: (033) 260 4191

3200

Attention: Mr Al Cassim

PROVINCIAL NOTICE 93 OF 2019

KWAZULU-NATAL LAND ADMINISTRATION AND IMMOVABLE ASSET MANAGEMENT ACT, 2014 (ACT No. 2 OF 2014)

NOTICE IN TERMS OF SECTION 5 (3) OF THE KWAZULU-NATAL LAND ADMINISTRATION AND IMMOVABLE ASSET MANAGEMENT ACT, 2014 (ACT NO. 2 OF 2014)

In terms of Section 5 (2) of the KwaZulu-Natal Land Administration and Immovable Asset Management Act, 2014 (Act No. 2 of 2014), I Mr RR Pillay, Member of the Executive Council for Human Settlements and Public Works of the KwaZulu-Natal Provincial Government hereby give notice that I intend disposing the below mentioned property to the Department of Rural Development and Land Reform by way of donation for the informal Rights purposes

1. Property description: Portion 19 of The Farm Lindley No. 16093, registration division FT

2. Street Address: Not Available

3. Extent: 3,2472 HA

4. **Title Deed**: T2557/1995

5. Applicable rights over property: None

6. Current Zoning: Unknown

7. Magisterial District: eThekwini Municipality

8. Current usage: Vacant Land

9. Improvements: Vacant Land

Written representations with regard to the proposed disposal can be made, within thirty (30) days of the publication of this notice to the Head: Public Works (KwaZulu-Natal) at the address hereunder for consideration

Contact details

Head: Public Works KZN

191 Prince Alfred Street Enquiries person: Mr Al Cassim

Private Bag X 9041 Tel. No.: (033) 260 4204

Pietermaritzburg Fax. No.: (033) 260 4191

3200

Attention: Mr Al Cassim

PROVINCIAL NOTICE 94 OF 2019

KWAZULU-NATAL LAND ADMINISTRATION AND IMMOVABLE ASSET MANAGEMENT ACT, 2014 (ACT No. 2 OF 2014)

NOTICE IN TERMS OF SECTION 5 (3) OF THE KWAZULU-NATAL LAND ADMINISTRATION AND IMMOVABLE ASSET MANAGEMENT ACT, 2014 (ACT NO. 2 OF 2014)

In terms of Section 5 (2) of the KwaZulu-Natal Land Administration and Immovable Asset Management Act, 2014 (Act No. 2 of 2014), I Mr RR Pillay, Member of the Executive Council for Human Settlements and Public Works of the KwaZulu-Natal Provincial Government hereby give notice that I intend granting occupation of the below mentioned property to Wits Health Consortium on behalf of Department Health for conducting clinical trials on MDR TB treatment at King Dinuzulu Hospital Complex for a period of seven (07) years at nil rental.

1. Property description: Erf 338 of Springfield, Registration Division –FT

2. Building name: King Dinizulu Hospital (Old lab building)

3. Physical Address: 75 Dr R.D. Naidu Drive, Sydenham

4. **Extent**: 109m²

5. Title Deed: T7550/2011

6. Applicable rights over property: None

7. Current Zoning: Institutional

8. Magisterial District: Ethekwini District

9. Current usage: Vacant and unutilized building

10. Improvements: Laboratory Building

Written representations with regard to this proposal can be made, within thirty (30) days of the publication of this notice to the Head: Public Works (KwaZulu-Natal) at the address hereunder for consideration

Contact details

Head: Public Works KZN

191 Prince Alfred Street Enquiries person: Mr Al Cassim
Private Bag X 9041 Tel. No.: (033) 260 4204
Pietermaritzburg Fax. No.: (033) 260 4191

3200

Attention: Mr Al Cassim

Mr. R. R. Pillay Date

Honourable MEC: Human Settlement and Public Works



GAZETTE LGKZNG12-2019-JUN

1) Application Number: APPROS0338 2) Applicant Address: 1 Applicant Address: 1 Association: MSSIBAMBISANE TAXI OWNERS ASSOCIATION 2) Existing Licence Holder: NOT APPLICABLE 3) Applicant Address: 1 DNO. NOT APPLICABLE 4) Existing Licence Holder: NOT APPLICABLE 6) Existing Licence Holder: NOT APPLICABLE 7) Type of application: ADD AUTHORISATIONS/ROUTES 8) Operating Licence Number: LGKZN0603000207 9) Vehicle Type: MINIBLS 10) 1 X 15 (SEATED) = 0 (STANDING) 11) Region: UNISHAN/AKUDE 12 KEPRER/202240 - JOZINI TO MBAZWANA 13 PROM JOZINI TAXI RANK TO MBAZWANA 14 PROM JOZINI TAXI RANK TO MBAZWANA 15 PROM JOZINI TAXI RANK TO MBAZWANA 16 PROM JOZINI TAXI RANK TO MBAZWANA 16 PROM JOZINI TAXI RANK TO MBAZWANA 17 PROM JOZINI TAXI RANK TO MBAZWANA 18 PROM JOZINI TAXI RANK TO MSELENI TUNN RIGHT INTO P444 TOWN SELENI D1885 PICK AND DROP AND RETURN, PICK AND DROP USING THE SAM ROUTE. 17 KEPRER/2782380 - JOZINI TO KWALOBE TURN RIGHT INTO P444 TOWN SELENI D1885 PICK AND DROP AND RETURN PICK AND DROP AND RETURN BACK AND DROP				ALGION. ALL
ID NO. 5808/210474882 ASSOCIATION JOZNI SISTEMING LICENCE HOLDIER: NOT APPLICABLE G) Existing Licence Holder: NOT APPLICABLE G) Existing Licence Holder: NOT APPLICABLE TO NO. NOT APPLICABLE TO APPLI	1)	Application Number: APP0050328	2)	Gazette Number: LGKZNG12-2019-JUN
5) Existing Licence Holder: NOT APPLICABLE (9) Existing Licence Holder Address: NOT APPLICABLE (10 N. NOT APPLICABLE) 7) Type of application: ADD AUTHORISATIONS/ROUTES (8) Operating Licence Number: LGKZN0603000207 Vehicle Type: MINIBUS (10) 1 X 15 (SEATED) + 0 (STANDING) 11) Region: UMCHANYAKUDE (10) 10 MSZWANA (11) Region: UMCHANYAKUDE (10) 1 X 15 (SEATED) + 0 (STANDING) 12. ROUTE (10) ROU	,	ID NO. 6508210474082	4)	PO BOX 77023
ID NO. NOT APPLICABLE 7) Type of application: ADD AUTHORISATIONS/ROUTES 8) Operating Licence Number: LGKZN0603000207 9) Vehicle Type: Minibus 10) 1 X 15 (SEATED) + 0 (STANDING) 121. Region: UMCHANYACUDE 121. REGION: UMCHANYACUDE 122. REPRECZ78228-1, JOZNH TO MBAZWANA TURN RIGHT INTO P444, TURN RIGHT INTO P444 TO MBAZWANA AND RETURN, PICK AND DROP USING TH ROW JOZNH TAXI RANK TO MBAZWANA TURN RIGHT INTO P444, TURN RIGHT INTO P444 TO MBAZWANA AND RETURN, PICK AND DROP USING TH ROW JOZNH TAXI RANK TO MSELEN TURN RIGHT INTO P444 TURN RIGHT INTO D444 TO MBAZWANA AND RETURN, PICK AND DROP USING THE SAM ROUTE. 123. REPRECZ78238-1, JOZNH TO KWALOBE PROM JOZNH TAXI RANK TO MSELEN TURN RIGHT INTO P444 TURN RIGHT INTO D820 TO KWALOBE PICK AND DROP AND RETURN BACK AND DROP USING THE SAM ROUTE. 124. IZPERECZ78238-1, JOZNH TO GUINN PROM JOZNH TAXI RANK TO GUINNI TURN RIGHT INTO P444 TURN RIGHT INTO D820 TO KWALOBE PICK AND DROP AND RETURN BACK AND DROP USING THE SAM ROUTE. 125. REPREMCZ78281- JOZNH TO MHELKAZI PROM JOZNH TAXI RANK TO GUINNI TURN RIGHT INTO A1138 GUINN PICK AND DROP AND RETURN USING THE SAME ROUTE. 126. REPREMCZ78281- JOZNH TO MHELKAZI PROM JOZNH TAXI RANK TO MELEKAZI MKUZE P.2-8 TURN LEFT INTO D1897 TO MHELKAZI AND RETURN ON THE SAME ROUTE. 127. REPREMCZ78281- JOZNH TO WELAKURHANYA PROM JOZNH TAXI RANK TO TO SHAMENH P2-8 TURN RIGHT INTO P436 TURN LEFT INTO D464 TURN RIGHT INTO P2-8 TURN LEFT INTO A1137 TO WELAKURHANYA BAKIZE NO TURN RIGHT INTO D465 TURN RIGHT INTO D465 TURN RIGHT INTO P2-8 TURN LEFT INTO A1137 TO WELAKURHANYA BAKIZE NO TURN RIGHT INTO P236 TURN LEFT INTO D485 TO MAVELA PICK AND DROP AND RETURN USING THE SAME ROUTE. 127. KEPRERCZ782831- JOZNH TO SHAMENH P2-8 TURN RIGHT INTO P3-8 TURN RIGHT INTO P3-8 TURN RIGHT INTO P3-8 TURN RIGHT INTO P3-8 TURN RIGHT INTO NA TO P3-8 TURN RIGHT INTO P3-8 TURN R				
9 Vehicle Type: MINIEUS 10 1 X 15 (SEATED) + 0 (STANDING) 11-11 Region: UMKHANYAKUDE 11-12 KEPRERCE/REZ80-JOZINI TO MBAZWANA 11-12 KEPRERCE/REZ80-JOZINI TO MBAZWANA 11-12 KEPRERCE/REZ80-JOZINI TO MBAZWANA 11-12 KEPRERCE/REZ80-JOZINI TO MBAZWANA 11-12 KEPRERCE/REZ80-JOZINI TO MSELENI 12-13 KEPRERCE/REZ80-JOZINI TO MSELENI 13-14 KEPRERCE/REZ80-JOZINI TO MSELENI 14-15 KEPRERCE/REZ80-JOZINI TO MSELENI 15-16 KEPRERCE/REZ80-JOZINI TO KWALOBE 16-16 KEPRERCE/REZ80-JOZINI TO KWALOBE 16-16 KEPRERCE/REZ80-JOZINI TO KWALOBE 17-16 KEPRERCE/REZ80-JOZINI TO KWALOBE 18-16 KEPRERCE/REZ80-JOZINI TO KWALOBE 18-16 KEPRERCE/REZ80-JOZINI TO KWALOBE 18-16 KEPRERCE/REZ80-JOZINI TO KWALOBE 18-16 KEPRERCE/REZ80-JOZINI TO MELEKAZI MKUZE PE-20 TURN LEFT INTO DEBATURN LEFT INTO DEBATURN ON THE SAME ROUTE 18-17 KEPRERCE/REZ80-JOZINI TO MELEKAZI 18-18 KEPRERCE/REZ80-JOZINI TO MELEKAZI MKUZE PE-20 TURN LEFT INTO DEBATURN LEFT INTO DEBATURN ON THE SAME ROUTE 18-18 KEPRERCE/REZ80-JOZINI TO MELEKAZI MKUZE PE-20 TURN LEFT INTO DEBATURN LEFT INTO DEBATURN ON THE SAME ROUTE 18-18 KEPRERCE/REZ80-JOZINI TO TSHANENI 18-19 KEPRERCE/REZ80-JOZINI TO MELEKAZI MKUZE PE-20 TURN LEFT INTO DEBATURN LEFT INTO DEBATURN DEBATURN USING THE SAME ROUTE 18-18 KEPRERCE/REZ80-JOZINI TO TSHANENI 18-19 KEPRERCE/REZ80-JOZINI TO MAWELA STORE PE-20 TURN RIGHT INTO PE30 TURN LEFT INTO DEBATURN USING THE SAME ROUTE 18-18 KEPRERCE/REZ80-JOZINI TO MAWELA STORE PE-20 TURN RIGHT INTO PE30 TURN LEFT INTO PA40 LEFT DO TURN DIBBAT AND PICK AND DROP AND RETURN USING THE SAME ROUTE 18-19 KEPRERCE/REZ80-JOZINI TO MAWELA STORE PE-20 TURN RIGHT INTO PE32			6)	
11) Region: UMXHANYAKUDE 12.1 KZPRERCZP8280 - JOZINI TO MBAZWANA 1500 REGIONAL STANDARY TO MBAZWANA TURN RIGHT INTO P444, TURN RIGHT INTO P444 TO MBAZWANA AND RETURN, PICK AND DROP USING TIS 12.2 KZPRERCZP8280 - JOZINI TO MSELENI 13.3 KZPRERCZP8280 - JOZINI TO MSELENI TURN RIGHT INTO P444 TO MSELENI D1885 PICK AND DROP AND RETURN, PICK AND DROP USING THE SAM 13.3 KZPRERCZP8280 - JOZINI TO KWAJOBE 14.4 KZPRERCZP8280 - JOZINI TO KWAJOBE 15.4 KZPRERCZP8280 - JOZINI TO KWAJOBE TURN RIGHT INTO P444 TURN RIGHT INTO D820 TO KWAJOBE PICK AND DROP AND RETURN BACK AND DR 15.4 KZPRERCZP8280 - JOZINI TO GWIND 16.5 KZPRERCZP8280 - JOZINI TO GWIND 17.5 KZPRERCZP8280 - JOZINI TO MHELKAZI 17.5 KZPRERCZP8280 - JOZINI TO MHELKAZI 18.6 KZPRERCZP8280 - JOZINI TO MHELKAZI 18.6 KZPRERCZP8280 - JOZINI TO WELAKURHANYA 18.6 KZPRERCZP8280 - JOZINI TO STANDENI 18.6 KZPRERCZP8280 - JOZINI TO MAWELA 18.6 KZPRERC	7)	Type of application: ADD AUTHORISATIONS/ROUTES	8)	Operating Licence Number: LGKZN0603000207
12.1 KZPRERCZ782240 - JOZINI TO MBAZWANA FROM JCZINI TAXI RANK TO MBAZWANA TURN RIGHT INTO P444, TURN RIGHT INTO P444 TO MBAZWANA AND RETURN, PICK AND DROP USING TI SAME ROUTE 12.2 KZPRERCZ782280 - JOZINI TO MSELENI FROM JCZINI TAXI RANK TO MSELENI TURN RIGHT INTO P444 TO MSELENI D1885 PICK AND DROP AND RETURN, PICK AND DROP USING TI REPORT JCZINI TAXI RANK TO KWALOBE FROM JCZINI TAXI RANK TO KWALOBE FROM JCZINI TAXI RANK TO KWALOBE FROM JCZINI TAXI RANK TO KWALOBE TURN RIGHT INTO P444 TURN RIGHT INTO D820 TO KWALOBE PICK AND DROP AND RETURN BACK AND DR OFF USING THE SAME ROUTE. 12.4 KZPRERCZ782389 - JOZINI TO KUALOBE FROM JCZINI TAXI RANK TO BULINI TURN RIGHT INTO A138 GUJINI PICK AND DROP AND RETURN USING THE SAME ROUTE. 12.5 KZPRERCZ782389 - JOZINI TO MALEKAZI FROM JCZINI TAXI RANK TO DUELAKUKHANYA FROM JCZINI TAXI RANK TO DUELAKUKHANYA FROM JCZINI TAXI RANK TO VELAKUKHANYA FROM JCZINI TAXI RANK TO TO SHANKINI RIGHT INTO CAND DROP ON THE SAME ROUTE FROM JCZINI TAXI RANK TO TISHANENI P2-8 TURN RIGHT INTO P236 TURN LEFT INTO D484 TURN RIGHT INTO P2-8 TURN LEFT INTO A1 TURN RIGHT INTO A115 SO VELAKUKHANYA AND RETURN PICK AND DROP ON THE SAME ROUTE FROM JCZINI TAXI RANK TO TISHANENI P2-8 TURN RIGHT INTO P236 TURN LEFT INTO D482 TURN RIGHT INTO N2 TO PONGOLA TOWN PICK AND DROP AND RETURN PICK ROPPO ON THE SAME ROUTE 12.6 KZPRERCZ7828583 - JOZINI TO TRAVELA STORE P2-8 TURN RIGHT INTO P236 TURN LEFT INTO D483 TOWN RAVELA PICK AND DROP AND RETURN PICK ROPPO ON THE SAME ROUTE 12.7 KZPRECZ7828583 - JOZINI TO TO MAYELA FROM JCZINI TAXI RANK TO MAYELA STORE P2-8 TURN RIGHT INTO P236 TURN LEFT INTO D483 TO MAYELA PICK AND DROP AND RETURN USING THE FROM JCZINI TAXI RANK TO DAWELA FROM JCZINI TAXI RANK TO DAWELA STORE P2-8 TURN RIGHT INTO P236 TURN LEFT INTO P449 LEFT D9 TURN D1834 AND GO STRAIGHT TO KWASHIKHEMEL PICK AND DROP AND RETURN USING THE SAME ROUTE 12.1 KZPR	1	Vehicle Type: MINIBUS	•	1 X 15 (SEATED) + 0 (STANDING)
FROM JOZINI TAXI RANK TO MBAZWANA TURN RIGHT INTO P444, TURN RIGHT INTO P444 TO MBAZWANA AND RETURN, PICK AND DROP USING TI MADE ROUTE. FROM JOZINI TAXI RANK TO MSELENI TURN RIGHT INTO P444 TO MSELENI D1885 PICK AND DROP AND RETURN, PICK AND DROP USING THE SAM ROUTE. 12.3 KZPPERGZ782393 JOZINI TO KWAJOBE TURN RIGHT INTO P444 TURN RIGHT INTO D820 TO KWAJOBE PICK AND DROP AND RETURN BACK AND DP OFF USING THE SAME ROUTE. 12.4 KZPPERGZ782393 JOZINI TO MULEKAZI 12.5 KZPPERGZ782393 JOZINI TO MULEKAZI 12.6 KZPPERGZ782393 JOZINI TO MULEKAZI 12.6 KZPPERGZ782393 JOZINI TO MULEKAZI 12.7 KZPPERGZ782393 JOZINI TO MULEKAZI 12.8 KZPPERGZ782393 JOZINI TO MULEKAZI 12.9 KZPPERGZ782393 JOZINI TO MULEKAZI 12.9 KZPPERGZ782393 JOZINI TO MULEKAZI 12.0 KZPPERGZ782393 JOZINI TO MULEKAZI 12.1 KZPPERGZ782393 JOZINI TO MULEKAZI 12.2 KZPPERGZ782393 JOZINI TO MULEKAZI 12.3 KZPPERGZ782393 JOZINI TO MULEKAZI 12.4 KZPPERGZ782393 JOZINI TO WULEKAZI 12.5 KZPPERGZ782393 JOZINI TO WULEKAZI 12.6 KZPPERGZ782393 JOZINI TO WULEKAZI 12.7 KZPPERGZ782393 JOZINI TO SHANBENI P2-8 TURN LEFT INTO D1897 TO MHLEKAZI AND RETURN RIGHT INTO P2-8 TURN LEFT INTO A1 TURN LEFT INTO D1891 TO MAVELA PICK AND DROP AND RETURN VERTIFICATION A1 TURN RIGHT INTO A1 TO SHANBENI P2-8 TURN LEFT INTO D1893 TO MAVELA PICK AND DROP AND RETURN USING THE SAME ROUTE. 12.7 KZPPERGZ782393 JOZINI TO SHANBENI P2-8 TURN RIGHT INTO P236 TURN LEFT INTO D1823 TO MAVELA PICK AND DROP AND RETURN USING THE SAME ROUTE. 12.8 KZPPERGZ782393 JOZINI TO MAVELA PICK AND SHOP AND RETURN USING THE SAME ROUTE. 12.9 KZPPERGZ782393 JOZINI TO SHANBENI P2-8 TURN RIGHT INTO P236 TURN LEFT INTO K1823 TO MAVELA PICK AND DROP AND RETURN USING THE SAME ROUTE. 12.1 KZPPERGZ782393 JOZINI TO WASHIKEMELE LE COLOR OF TO THE SAME ROUTE. 12.1 KZPPERGZ782393 JOZINI TO WASHIKEMELE LE COLOR OF TO THE SAME ROUTE. 12.1 KZPPERGZ782393 JOZINI TO WASHIKEMELE LE COLOR OF THE SAME ROUTE. 12.1 KZPPERGZ782393 JOZINI TO WASHIKEMELE LE COLOR OF THE SAME ROUTE. 12.1 KZPPERGZ782393 JOZINI TO MANDELIA BURIN THE	11)	Region: UMKHANYAKUDE		
SAME ROUTE. 2. KZPERCZ76289 - JOZINI TO MSELENI TURN RIGHT INTO P444 TO MSELENI D1885 PICK AND DROP AND RETURN, PICK AND DROP USING THE SAM ROUTE. 12.3 KZPRERCZ762838 - JOZINI TO KWAJOBE TURN RIGHT INTO P444 TURN RIGHT INTO D820 TO KWAJOBE PICK AND DROP AND RETURN BACK AND DROP OF USING THE SAME ROUTE. 12.4 KZPRERCZ762837 - JOZINI TO KWAJOBE TURN RIGHT INTO P444 TURN RIGHT INTO D820 TO KWAJOBE PICK AND DROP AND RETURN BACK AND DROP OF USING THE SAME ROUTE. 12.5 KZPRERCZ762837 - JOZINI TO GULINI PROM JOZINI TAXI RIANK TO GULINI TURN RIGHT INTO A1138 GUJINI PICK AND DROP AND RETURN USING THE SAME ROUTE. 12.5 KZPRERCZ762496 - JOZINI TO MILLEKAZI PROM JOZINI TAXI RIANK TO MILLEKAZI MKUZE P-2-8 TURN LEFT INTO D1887 TO MILLEKAZI AND RETURN ON THE SAME ROUTE PICK AND DROP. 12.6 KZPRERCZ762493 - JOZINI TO WELAKUHANYA MAUD RETURN LEFT INTO D1887 TO MILLEKAZI AND RETURN ON THE SAME ROUTE PICK AND DROP. 12.7 KZPRERCZ762834 - JOZINI TO YUELAKUHANYA MAN DRETURN PICK AND DROP ON THE SAME ROUTE. 12.8 KZPRERCZ762834 - JOZINI TO TSHANENI PROM JOZINI TAXI RIANK TO TO MAVELA STORE PROM JOZINI TAXI RIANK TO TO MAVELA STORE PROM JOZINI TAXI RIANK TO TO MAVELA STORE PROM JOZINI TAXI RIANK TO DROPOLA PROM JOZINI TAXI RIANK TO PONGOLA PROM JOZINI TAXI RIANK TO RETURN USING THE SAME ROUTE. 12.11 KZPRERCZ762881 - JOZINI TO KWASIKHEMELELE JOZINI RY TURN RIGHT INTO P522 BHAMBANANA TURN L	12.1	KZPRERC2762240 - JOZINI TO MBAZWANA		
FROM JOZINI TAXI RANK TO MSELENI TURN RIGHT INTO P444 TO MSELENI D1885 PICK AND DROP AND RETURN, PICK AND DROP USING THE SAME ROUTE. 7. KPPERCZ762338 - JOZINI TO KWAJOBE FROM JOZINI TAXI RANK TO KWAJOBE TURN RIGHT INTO P444 TURN RIGHT INTO D820 TO KWAJOBE PICK AND DROP AND RETURN BACK AND DROP OFF USING THE SAME ROUTE. 7. KPPERCZ762338 - JOZINI TO GUJINI TURN RIGHT INTO A1138 GUJINI PICK AND DROP AND RETURN USING THE SAME ROUTE. 7. KPPERCZ762438 - JOZINI TO GUJINI TURN RIGHT INTO A1138 GUJINI PICK AND DROP AND RETURN USING THE SAME ROUTE. 7. KPPERCZ762438 - JOZINI TO MHLEKAZI MKUZE P2-8 TURN LEFT INTO D1887 TO MHLEKAZI AND RETURN ON THE SAME ROUTE PICK AND DROP. 7. KPPERCZ762438 - JOZINI TO WELAKUKHANYA AND RETURN PICK AND DROP ON THE SAME ROUTE. 7. KPPERCZ762634 - JOZINI TO TSHANENI FROM JOZINI TAXI RANK TO VELAKUKHANYA AND RETURN PICK AND DROP ON THE SAME ROUTE. 7. KZPRERCZ762534 - JOZINI TO TSHANENI FROM JOZINI TAXI RANK TO MAYELA STORE P2-8 TURN RIGHT INTO P236 TURN LEFT INTO K1823 TO MAYELA PICK AND DROP AND RETURN PICK AND DROP ON THE SAME ROUTE. 7. KZPRERCZ762635 - JOZINI TO MAYELA FROM JOZINI TAXI RANK TO MAYELA STORE P2-8 TURN RIGHT INTO P236 TURN LEFT INTO K1823 TO MAYELA PICK AND DROP AND RETURN PICK AND DROP ON THE SAME ROUTE. 7. KZPRERCZ762635 - JOZINI TO KWASIKHEMELELE JOZINI NZ TURN RIGHT P222 TURN RIGHT INTO P449 LEFT D9 TURN D1834 AND GO STRAIGHT TO KWASIKHEMELEE FOR JOZINI TAXI RANK TO ROMOGLA TURN LEFT FROM TAXI RANK STRAIGHT TO THE SAME ROUTE. 7. KZPRERCZ762637 - JOZINI TO KWASIKHEMELELE JOZINI NZ TURN RIGHT PS22 BHAMBANANA TURN LEFT INTO P443 TO D1841 TURN LEFT TO D1911 EKUHLEH CHING PICK AND DROP AND RETURN USING THE SAME ROUTE. 7. KZPRERCZ762637 - JOZINI TO KWASIKHEMELELE JOZINI NZ TURN RIGHT INTO P522 BHAMBANA		FROM JOZINI TAXI RANK TO MBAZWANA TURN RIGHT INTO P444, TURN F SAME ROUTE.	RIGHT INTO	P444 TO MBAZWANA AND RETURN, PICK AND DROP USING THE
ROUTE. 3. KZPRERCZ782383 - JOZINI TO KWAJOBE TURN RIGHT INTO P444 TURN RIGHT INTO D820 TO KWAJOBE PICK AND DROP AND RETURN BACK AND DROP AND RETURN BACK AND DROP AND RETURN BACK AND DROP AND THE SAME ROUTE. 12.4 KZPRERCZ782387 - JOZINI TO GUJINI 12.5 KZPRERCZ782387 - JOZINI TO MILLEKAZI 12.6 KZPRERCZ782438 - JOZINI TO MILLEKAZI 12.7 KZPRERCZ782438 - JOZINI TO MILLEKAZI 12.8 KZPRERCZ782438 - JOZINI TO WILLEKAZI 12.8 KZPRERCZ78248 - JOZINI TO WILLEKAZI 12.9 KZPRERCZ78248 - JOZINI TO WILLEKAZI 12.1 KZPRERCZ78248 - JOZINI TO WILLEKAZI 12.2 KZPRERCZ78248 - JOZINI TO WILLEKAZI 12.3 KZPRERCZ78248 - JOZINI TO WILLEKAZI 12.4 KZPRERCZ782834 - JOZINI TO WILLEKAZI 12.5 KZPRERCZ782834 - JOZINI TO WILLEKAZI 12.6 KZPRERCZ782834 - JOZINI TO WILLEKAZI 12.7 KZPRERCZ782834 - JOZINI TO WILLEKAZI 12.8 KZPRERCZ782834 - JOZINI TO WILLEKAZI 12.8 KZPRERCZ782834 - JOZINI TO WILLEKAZI 12.8 KZPRERCZ782834 - JOZINI TO WILLEKAZI 12.9 KZPRERCZ782834 - JOZINI TO WILLEKAZI 12.9 KZPRERCZ782834 - JOZINI TO WILLEKAZI 12.1 KZPRERCZ782834 - JOZINI TO WILLEKAZI 12.2 KZPRERCZ782834 - JOZINI TO WILLEKAZI 12.3 KZPRERCZ782834 - JOZINI TO WILLEKAZI 12.4 KZPRERCZ782834 - JOZINI TO WILLEKAZI 12.5 KZPRERCZ782835 - JOZINI TO WILLEKAZI 12.6 KZPRERCZ782835 - JOZINI TO WILLEKAZI 12.7 KZPRERCZ782835 - JOZINI TO WILLEKAZI 12.8 KZPRERCZ782835 - JOZINI TO WILLEKAZI 12.8 KZPRERCZ782835 - JOZINI TO WILLEKAZI 12.9 KZPRERCZ782835 - JOZINI TO WILLEKAZI 12.1 KZPRERCZ782835 - JOZINI TO WILLEKA	12.2	KZPRERC2762289 - JOZINI TO MSELENI		
FROM JOZINI TAXI RANK TO KWAJOBE TURN RIGHT INTO P444 TURN RIGHT INTO D820 TO KWAJOBE PICK AND DROP AND RETURN BACK AND DROPF USING THE SAME ROUTE. 12.4 KZPRERCZ782837 - JOZINI TO GUINI FROM JOZINI TAXI RANK TO GUINI TURN RIGHT INTO A1138 GUINI PICK AND DROP AND RETURN USING THE SAME ROUTE. 12.5 KZPRERCZ782486 - JOZINI TO MHLEKAZI FROM JOZINI TAXI RANK TO MHLEKAZI MKUZE P.2-8 TURN LEFT INTO D1887 TO MHLEKAZI AND RETURN ON THE SAME ROUTE PICK AND DROP. 12.6 KZPRERCZ782486 - JOZINI TO WELAKUKHANYA KIZIKI KZPRERCZ782486 - JOZINI TO WELAKUKHANYA FROM JOZINI TAXI RANK TO WELAKUKHANYA KIZIKI RIGHT INTO A1133 TO VELAKUKHANYA KIZIKI RIGHT INTO A1133 TO VELAKUKHANYA KIZIKI RIGHT INTO A1133 TO VELAKUKHANYA AND RETURN PICK AND DROP ON THE SAME ROUTE. 12.7 KZPRERCZ782834 - JOZINI TO TSHANENI FROM JOZINI TAXI RANK TO TSHANENI P2-8 TURN RIGHT INTO P236 TURN LEFT INTO D1823 TO MAVELA PICK AND DROP AND RETURN USING THE SAME ROUTE. 12.8 KZPRERCZ782835 - JOZINI TO MAVELA FROM JOZINI TAXI RANK TO TSHANENI P2-8 TURN RIGHT INTO P236 TURN LEFT INTO K1823 TO MAVELA PICK AND DROP AND RETURN PICK AND DROP ON THE SAME ROUTE. 12.9 KZPRERCZ782832 - JOZINI TO MAVELA FROM JOZINI TAXI RANK TO PONGOLA TURN LEFT FROM TAXI RANK STRAIGHT AND TURN RIGHT INTO N2 TO PONGOLA TOWN PICK AND DROP A RETURN USING THE SAME ROUTE. 12.10 KZPRERCZ782832 - JOZINI TO ROWASIKHEMELELE FROM JOZINI TAXI RANK TO WASIKHEMELELE FROM JOZINI TAXI RANK TO WASIKHEMELELE FROM JOZINI TAXI RANK TO KASIKHEMELELE FROM JOZINI TAXI RAN			NI D1885 P	ICK AND DROP AND RETURN, PICK AND DROP USING THE SAME
OFF USING THE SAME ROUTE. 12.4 KZPRERCZ78287 - JOZINI TO GUJINI TO HIGHT INTO A1138 GUJINI PICK AND DROP AND RETURN USING THE SAME ROUTE. 12.5 KZPRERCZ78248 - JOZINI TO MILLEKAZI KZPRERCZ78248 - JOZINI TO MILLEKAZI KZPRERCZ78248 - JOZINI TO MILLEKAZI KINEZ P.2-8 TURN LEFT INTO D1887 TO MILLEKAZI AND RETURN ON THE SAME ROUTE PICK AND DROP. 12.6 KZPRERCZ78248 - JOZINI TO VELAKUKHANYA MKUZE NZ TURN LEFT INTO D484 TURN LEFT INTO D484 TURN RIGHT INTO P2-8 TURN LEFT INTO A17 TURN RIGHT INTO TA153 TO VELAKUKHANYA AND RETURN PICK AND DROP ON THE SAME ROUTE. 12.7 KZPRERCZ782534 - JOZINI TO TSHANENI 12.8 KZPRERCZ782534 - JOZINI TO TSHANENI 12.8 KZPRERCZ782535 - JOZINI TO MAVELA 12.9 KZPRERCZ782536 - JOZINI TO MAVELA 12.9 KZPRERCZ782530 - JOZINI TO MAVELA 12.9 KZPRERCZ782530 - JOZINI TO MAVELA STORE P2-8 TURN RIGHT INTO P236 TURN LEFT INTO K1823 TO MAVELA PICK AND DROP AND RETURN PICK DROP ON THE SAME ROUTE. 12.10 KZPRERCZ782530 - JOZINI TO PORGOLA 12.10 KZPRERCZ782530 - JOZINI TO EVALUENCE JOZINI NO TURN RIGHT P222 TURN RIGHT INTO N2 TO PONGOLA TOWN PICK AND DROP AND RETURN USING THE SAME ROUTE. 12.11 KZPRERCZ782570 - JOZINI TO EVALUENCE JOZINI N2 TURN RIGHT P222 TURN RIGHT INTO P449 LEFT D9 TURN D1834 AND GO STRAIGHT TO KWASKHEMELELE PICK AND DROP AND RETURN USING THE SAME ROUTE. 12.11 KZPRERCZ782730 - JOZINI TO EVALUENCE JOZINI N2 TURN RIGHT P222 TURN RIGHT NOT P449 LEFT INTO P443 TO D1841 TURN LEFT TO D1911 EKUHLEN LOLINI POKA AND DROP AND RETURN USING THE SAME ROUTE. 12.12 KZPRERCZ782730 - JOZINI TO EVALUENCE JOZINI N2 TURN RIGHT P522 BHAMBANANA TURN LEFT INTO P443 TO D1841 TO MANYISENI CLINIC PA AND DROP AND RETURN USING THE SAME ROUTE. 12.11 KZPRERCZ782730 - JOZINI TO MANYISENI CLINIC JOZINI N2 TURN RIGHT INTO P522 BHAMBANANA	12.3	KZPRERC2762338 - JOZINI TO KWAJOBE		
FROM JOZINI TAXI RANK TO GUJINI TURN RIGHT INTO A1138 GUJINI PICK AND DROP AND RETURN USING THE SAME ROUTE. 12.6 KZPRERC2782496 - JOZINI TO MHLEKAZI MKUZE P-2-8 TURN LEFT INTO D1887 TO MHLEKAZI AND RETURN ON THE SAME ROUTE PICK AND DROP. 12.6 KZPRERC2782495 - JOZINI TO WELAKUKHANYA MKUZE N2 TURN LEFT INTO D484 TURN LEFT INTO D494 TURN RIGHT INTO D795 TURN LEFT INTO D495 TURN LEFT INTO D496 TURN RIGHT INTO D795 TURN LEFT INTO D496 TURN RIGHT INTO D795 TURN LEFT INTO D496 TURN RIGHT INTO D795 TURN LEFT INTO D496 TURN LEFT INTO D496 TURN RIGHT INTO D795 TURN LEFT INTO D496 TURN LEFT INTO D497 AND DROP AND RETURN D497 AND DROP AND RETURN D497 AND DROP AND RETURN D497 AND DA797 AND D497 A			SHT INTO D	820 TO KWAJOBE PICK AND DROP AND RETURN BACK AND DROP
12.5 KZPRERCZ762436 - JOZINI TO MHLEKAZI MKUZE P-2-8 TURN LEFT INTO D1887 TO MHLEKAZI AND RETURN ON THE SAME ROUTE PICK AND DROP. 12.6 KZPRERCZ762485 - JOZINI TO VELAKUKHANYA FROM JOZINI TAXI RANK TO VELAKUKHANYA MKUZE NZ TURN LEFT INTO D484 TURN LEFT INTO D464 TURN RIGHT INTO P2-8 TURN LEFT INTO A1 TURN RIGHT INTO P2-8 TURN LEFT INTO A1 TURN RIGHT INTO P2-8 TURN LEFT INTO A1 TURN RIGHT INTO A153 TO VELAKUKHANYA AND RETURN PICK AND DROP ON THE SAME ROUTE. 12.7 KZPRERCZ762634 - JOZINI TO TSHANENI FROM JOZINI TAXI RANK TO TSHANENI P2-8 TURN RIGHT INTO P236 TURN LEFT INTO D1823 TO MAVELA PICK AND DROP AND RETURN USING THI SAME ROUTE. 12.8 KZPRERCZ7626383 - JOZINI TO MAVELA FROM JOZINI TAXI RANK TO MAYELA STORE P2-8 TURN RIGHT INTO P236 TURN LEFT INTO K1823 TO MAVELA PICK AND DROP AND RETURN USING THE SAME ROUTE. 12.9 KZPRERCZ7626383 - JOZINI TO PONGOLA TURN LEFT FROM TAXI RANK STRAIGHT AND TURN RIGHT INTO N2 TO PONGOLA TOWN PICK AND DROP AND RETURN USING THE SAME ROUTE. 12.10 KZPRERCZ7626831 - JOZINI TO KWASIKHEMELELE FROM JOZINI TAXI RANK TO MANYISENI CLINIC JOZINI N2 TURN RIGHT P522 TURN RIGHT INTO P449 LEFT D9 TURN D1834 AND GO STRAIGHT TO KWASIKHEMELELE PICK AND DROP AND RETURN USING THE SAME ROUTE. 12.11 KZPRERCZ762769 - JOZINI TO EKUHLEHLENI FROM JOZINI TAXI RANK TO KWASIKHEMELELE JOZINI N2 TURN RIGHT P522 BHAMBANANA TURN LEFT INTO P443 TO D1841 TURN LEFT TO D1911 EKUHLEH CLINIC PICK AND DROP AND RETURN USING THE SAME ROUTE. 12.12 KZPRERCZ762769 - JOZINI TO MANYISENI CLINIC JOZINI N2 TURN RIGHT INTO P522 BHAMBANANA TURN LEFT INTO P443 TO D1841 TO MANYISENI CLINIC PAND DROP AND RETURN USING THE SAME ROUTE. 12.13 KZPRERCZ762779 - JOZINI TO MANYISENI CLINIC JOZINI N2 TURN RIGHT INTO P522 BHAMBANANA TURN LEFT INTO P443 TO INGWAVUMA PICK AND DROP AND RETURN USING THE SAME ROUTE. 12.14 KZPRERCZ762879 - JOZINI TO MANYISENI CLINIC JOZINI N2 TURN RIGHT INTO P522 BHAMBANANA TURN LEFT INTO P4	12.4	KZPRERC2762387 - JOZINI TO GUJINI		
FROM JOZINI TAXI RANK TO MHLEKAZI MKUZE P.2-8 TURN LEFT INTO D1887 TO MHLEKAZI AND RETURN ON THE SAME ROUTE PICK AND DROP. 12.6 KZPRERC2762485 - JOZINI TO WELAKUKHANYA MKUZE N2 TURN LEFT INTO D464 TURN LEFT INTO D464 TURN RIGHT INTO P2-8 TURN LEFT INTO A1 TURN RIGHT INTO A1153 TO VELAKUKHANYA MKUZE N2 TURN LEFT INTO D464 TURN LEFT INTO D464 TURN RIGHT INTO P2-8 TURN LEFT INTO A1 TURN RIGHT INTO A1153 TO VELAKUKHANYA AND RETURN PICK AND DROP ON THE SAME ROUTE. 12.7 KZPRERC2762534 - JOZINI TO TSHANENI 12.8 KZPRERC2762534 - JOZINI TO MAVELA 12.8 KZPRERC2762583 - JOZINI TO MAVELA 12.9 KZPRERC2762583 - JOZINI TO MAVELA 12.9 KZPRERC2762583 - JOZINI TO MAVELA 12.9 KZPRERC2762583 - JOZINI TO PONGOLA 12.9 KZPRERC2762583 - JOZINI TO PONGOLA 12.9 KZPRERC2762583 - JOZINI TO PONGOLA 12.9 KZPRERC2762583 - JOZINI TO KWASIKHEMELELE 12.10 KZPRERC2762583 - JOZINI TO KWASIKHEMELELE 12.11 KZPRERC2762581 - JOZINI TO KWASIKHEMELELE 12.12 KZPRERC2762581 - JOZINI TO KWASIKHEMELELE JOZINI N2 TURN RIGHT P522 TURN RIGHT INTO P449 LEFT D9 TURN D1834 AND GO STRAIGHT TO KWASIKHEMELELE PICK AND DROP AND RETURN USING THE SAME ROUTE. 12.11 KZPRERC2762593 - JOZINI TO KWHILEHLENI 12.12 KZPRERC2762759 - JOZINI TO SKUHLEHLENI 12.13 KZPRERC2762759 - JOZINI TO SKUHLEHLENI 12.14 KZPRERC2762759 - JOZINI TO SKUHLEHLENI 12.15 KZPRERC2762759 - JOZINI TO SKUHLEHLENI 12.16 KZPRERC2762759 - JOZINI TO SKUHLEHLENI 12.17 KZPRERC2762759 - JOZINI TO SKUHLEHLENI 12.18 KZPRERC2762759 - JOZINI TO SKUHLEHLENI 12.19 KZPRERC2762759 - JOZINI TO SKUHLEHLENI 12.10 KZPRERC2762759 - JOZINI TO SKUHLEHLENI 12.11 KZPRERC2762759 - JOZINI TO SKUHLEHLENI 12.12 KZPRERC2762759 - JOZINI TO SKUHLEHLENI 12.13 KZPRERC2762759 - JOZINI TO SKUHLEHLENI 12.14 KZPRERC2762759 - JOZINI TO SKUHLEHLENI 12.15 KZPRERC2762575 - JOZINI TO SKUHLEHLENI 12.16 KZPRERC2762575 - JOZINI TO SKUHLENI 12.17 KZPRERC2762575 - JOZINI TO SKUHLENI 12.18 KZPRERC2762575 - JOZINI TO SKUHLENI 12.19 KZPRERC2762575 - JOZINI TO SKUHLENI 12.19 KZPRERC2762575 - JOZINI TO SKUHLENI 12.10 KZPRERC2762575 - JOZINI TO SKUHLE			AND DRO	P AND RETURN USING THE SAME ROUTE.
12.6 KZPRERC2762485 - JOZINI TO VELAKUKHANYA FROM JOZINI TAXI RANK TO VELAKUKHANYA MKUZE N2 TURN LEFT INTO D464 TURN LEFT INTO D464 TURN RIGHT INTO D2-8 TURN LEFT INTO A1 TURN RIGHT INTO A1153 TO VELAKUKHANYA AMD RETURN PICK AND DROP ON THE SAME ROUTE. 12.7 KZPRERC2762594 - JOZINI TO TSHANENI FROM JOZINI TAXI RANK TO TSHANENI PROM JOZINI TAXI RANK TO TSHANENI P2-8 TURN RIGHT INTO P236 TURN LEFT INTO D1823 TO MAVELA PICK AND DROP AND RETURN USING THI SAME ROUTE. 12.8 KZPRERC2762583 - JOZINI TO MAVELA FROM JOZINI TAXI RANK TO MAVELA STORE P2-8 TURN RIGHT INTO P236 TURN LEFT INTO K1823 TO MAVELA PICK AND DROP AND RETURN USING THI EROM JOZINI TAXI RANK TO PONGOLA FROM JOZINI TAXI RANK TO PONGOLA TURN LEFT FROM TAXI RANK STRAIGHT AND TURN RIGHT INTO N2 TO PONGOLA TOWN PICK AND DROP A RETURN USING THE SAME ROUTE. 12.10 KZPRERC2762632 - JOZINI TO KWASIKHEMELELE FROM JOZINI TAXI RANK TO KWASIKHEMELELE JOZINI N2 TURN RIGHT P522 TURN RIGHT INTO P449 LEFT D9 TURN D1834 AND GO STRAIGHT TO KWASIKHEMELELE PICK AND DROP AND RETURN USING THE SAME ROUTE. 12.11 KZPRERC2762793 - JOZINI TO EKUHLEHLENI JOZINI N2 TURN RIGHT P522 BHAMBANANA TURN LEFT P443 TO D1841 TURN LEFT TO D1911 EKUHLEH CLINIC PICK AND DROP AND RETURN USING THE SAME ROUTE. 12.12 KZPRERC2762793 - JOZINI TO MANYISENI FROM JOZINI TAXI RANK TO MANYISENI CLINIC JOZINI N2 TURN RIGHT AT BHAMBANANA TURN LEFT INTO P443 TO D1841 TO MANYISENI CLINIC P AND DROP AND RETURN USING THE SAME ROUTE. 12.13 KZPRERC2762793 - JOZINI TO MANYISENI FROM JOZINI TAXI RANK TO INGWAVUMA JOZINI N2 TURN RIGHT INTO P522 BHAMBANANA TURN LEFT INTO P443 TO INGWAVUMA PICK AND DROP AND RETURN USING THE SAME ROUTE. 12.14 KZPRERC2762793 - JOZINI TO MORDAWUMA FROM JOZINI TAXI RANK TO INGWAVUMA JOZINI N2 TURN RIGHT INTO P522 BHAMBANANA TURN LEFT INTO D443 TO INGWAVUMA PICK AND DROP AND RETURN USING THE SAME ROUTE. 12.15 KZPRERC2762973 - JOZINI TO NDUMO FROM JOZINI TAXI RANK TURN RIGHT INTO P522 BHAMBANANA TURN LEFT INTO D435 UP TO NDUMO PICK AND DROP AND RETURN WITH PASSENGERS ON THE SAME ROUTE.	12.5			
FROM JOZINI TAXI RANK TO VELAKUKHANYA MIKUZE N2 TURN LEFT INTO D464 TURN LEFT INTO D464 TURN RIGHT INTO P2-8 TURN LEFT INTO A11 TURN RIGHT INTO A1153 TO VELAKUKHANYA AND RETURN PICK AND DROP ON THE SAME ROUTE. 12.7 KZPERCZ782534 - JOZINI TO TSHANENI FROM JOZINI TAXI RANK TO TSHANENI P2-8 TURN RIGHT INTO P236 TURN LEFT INTO D1823 TO MAVELA PICK AND DROP AND RETURN USING THIS SAME ROUTE. 12.8 KZPERCZ782583 - JOZINI TO MAVELA FROM JOZINI TAXI RANK TO MAVELA STORE P2-8 TURN RIGHT INTO P236 TURN LEFT INTO K1823 TO MAVELA PICK AND DROP AND RETURN PICK DROP ON THE SAME ROUTE. 12.9 KZPERCZ782583 - JOZINI TO PONGOLA FROM JOZINI TAXI RANK TO PONGOLA TURN LEFT FROM TAXI RANK STRAIGHT AND TURN RIGHT INTO N2 TO PONGOLA TOWN PICK AND DROP A FROM JOZINI TAXI RANK TO PONGOLA TURN LEFT FROM TAXI RANK STRAIGHT AND TURN RIGHT INTO N2 TO PONGOLA TOWN PICK AND DROP A FROM JOZINI TAXI RANK TO KWASIKHEMELELE FROM JOZINI TAXI RANK TO KWASIKHEMELELE JOZINI N2 TURN RIGHT P522 TURN RIGHT INTO P449 LEFT D9 TURN D1834 AND GO STRAIGHT TO KZPRERCZ782730 - JOZINI TO EKUHLEHLENI FROM JOZINI TAXI RANK TO EKUHLEHLENI STROM JOZINI TAXI RANK TO EKUHLEHLENI CICINE PICK AND DROP AND RETURN USING THE SAME ROUTE. 12.11 KZPRERCZ762730 - JOZINI TO EKUHLEHLENI FROM JOZINI TAXI RANK TO MANYISENI CLINICI JOZINI N2 TURN RIGHT P522 BHAMBANANA TURN LEFT INTO P443 TO D1841 TURN LEFT TO D1911 EKUHLEH CLINIC PICK AND DROP AND RETURN USING THE SAME ROUTE. 12.13 KZPRERCZ762739 - JOZINI TO INGWAVUMA FROM JOZINI TAXI RANK TO MANYISENI CLINICI JOZINI N2 TURN RIGHT AT BHAMBANANA TURN LEFT INTO P443 TO D1841 TO MANYISENI CLINIC P AND DROP AND RETURN USING THE SAME ROUTE. 12.14 KZPRERCZ762828 - JOZINI TO INGWAVUMA PICK AND DROP AND RETURN USING THE SAME ROUTE. 12.15 KZPRERCZ762928 - JOZINI TO INGWAVUMA PICK AND DROP AND RETURN USING THE SAME ROUTE. 12.16 KZPRERCZ762926 - JOZINI TO NDUMO FROM JOZINI TAXI RANK TURN RIGHT INTO P522 BHAMBANANA TURN LEFT INTO P443 TURN LEFT INTO D1837 TO INGWAVUMA PICK AND DROP AND RETURN WITH PASSENGER ON THE SAME ROUTE. 12.16 KZPR	10.6		887 TO MH	LEKAZI AND RETURN ON THE SAME ROUTE PICK AND DROP.
12.7 KZPRERC2762534 - JOZINI TO TSHANENI FROM JOZINI TAXI RANK TO TSHANENI P2-8 TURN RIGHT INTO P236 TURN LEFT INTO D1823 TO MAVELA PICK AND DROP AND RETURN USING THI SAME ROUTE. 12.8 KZPRERC2762583 - JOZINI TO MAVELA FROM JOZINI TAXI RANK TO MAVELA STORE P2-8 TURN RIGHT INTO P236 TURN LEFT INTO K1823 TO MAVELA PICK AND DROP AND RETURN PICK DROP ON THE SAME ROUTE. 12.9 KZPRERC2762632 - JOZINI TO PONGOLA FROM JOZINI TAXI RANK TO PONGOLA TURN LEFT FROM TAXI RANK STRAIGHT AND TURN RIGHT INTO N2 TO PONGOLA TOWN PICK AND DROP A RETURN USING THE SAME ROUTE. 12.10 KZPRERC2762681 - JOZINI TO KWASIKHEMELELE JOZINI N2 TURN RIGHT P522 TURN RIGHT INTO P449 LEFT D9 TURN D1834 AND GO STRAIGHT TO KWASIKHEMELELE PICK AND DROP AND RETURN USING THE SAME ROUTE. 12.11 KZPRERC276279 - JOZINI TO EKUHLEHLENI FROM JOZINI TAXI RANK TO KUMASIKHEMELELE NOTE. 12.12 KZPRERC276279 - JOZINI TO EKUHLEHLENI FROM JOZINI TAXI RANK TO KUMASIKHEMELELE NOTE. 12.13 KZPRERC276279 - JOZINI TO MANYISENI CLINIC PICK AND DROP AND RETURN USING THE SAME ROUTE. 12.14 KZPRERC276279 - JOZINI TO MANYISENI CLINIC JOZINI N2 TURN RIGHT P522 BHAMBANANA TURN LEFT INTO P443 TO D1841 TO MANYISENI CLINIC P AND DROP AND RETURN USING THE SAME ROUTE. 12.15 KZPRERC2762828 - JOZINI TO INGWAVUMA FROM JOZINI TAXI RANK TO INGWAVUMA PICK AND DRO AND RETURN USING THE SAME ROUTE. 12.16 KZPRERC2762829 - JOZINI TO INGWAVUMA PICK AND DROP AND RETURN USING THE SAME ROUTE. 12.17 KZPRERC2762829 - JOZINI TO NDUMO FROM JOZINI TAXI RANK TURN RIGHT INTO P522 BHAMBANANA TURN LEFT INTO D443 TO INGWAVUMA PICK AND DROP AND RETURN USING THE SAME ROUTE. 12.16 KZPRERC2762929 - JOZINI TO NDUMO FROM JOZINI TAXI RANK TURN RIGHT INTO P522 TURN RIGHT INTO P443 TURN LEFT INTO D435 UP TO NDUMO PICK AND DROP AND RETURN USING THE SAME ROUTE. 12.16 KZPRERC2762929 - JOZINI TO HLUHLUWE FROM JOZINI TAXI RANK TURN RIGHT INTO P522 BHAMBANANA TURN RIGHT INTO P443 TURN LEFT INTO D435 UP TO NDUMO PICK AND DROP PAND RETURN USING THE SAME ROUTE. 12.16 KZPRERC2762929 - JOZINI TO HLUHLUWE FROM JOZINI TAX	12.0	FROM JOZINI TAXI RANK TO VELAKUKHANYA MKUZE N2 TURN LEFT INTO	D D464 TUF	IN LEFT INTO D464 TURN RIGHT INTO P2-8 TURN LEFT INTO A1160
12.8 KZPRERC2762583 - JOZINI TO MAVELA 12.9 KZPRERC2762583 - JOZINI TO MAVELA STORE P2-8 TURN RIGHT INTO P236 TURN LEFT INTO K1823 TO MAVELA PICK AND DROP AND RETURN PICK DROP ON THE SAME ROUTE. 12.9 KZPRERC2762632 - JOZINI TO PONGOLA 12.10 KZPRERC2762632 - JOZINI TO PONGOLA TURN LEFT FROM TAXI RANK STRAIGHT AND TURN RIGHT INTO N2 TO PONGOLA TOWN PICK AND DROP AN RETURN USING THE SAME ROUTE. 12.10 KZPRERC2762681 - JOZINI TO KWASIKHEMELELE 12.11 KZPRERC2762681 - JOZINI TO KWASIKHEMELELE JOZINI N2 TURN RIGHT P522 TURN RIGHT INTO P449 LEFT D9 TURN D1834 AND GO STRAIGHT TO KWASIKHEMELELE PICK AND DROP AND RETURN USING THE SAME ROUTE. 12.11 KZPRERC2762730 - JOZINI TO EKUHLEHLENI JOZINI N2 TURN RIGHT P522 BHAMBANANA TURN LEFT P443 TO D1841 TURN LEFT TO D1911 EKUHLEH CLINIC PICK AND DROP AND RETURN USING THE SAME ROUTE. 12.12 KZPRERC2762779 - JOZINI TO MANYISENI CLINIC JOZINI N2 TURN RIGHT AT BHAMBANANA TURN LEFT INTO P443 TO D1841 TO MANYISENI CLINIC PAND BOROP AND RETURN USING THE SAME ROUTE. 12.13 KZPRERC2762828 - JOZINI TO INGWAVUMA FROM JOZINI N2 TURN RIGHT INTO P522 BHAMBANANA TURN LEFT INTO P443 TO D1841 TO MANYISENI CLINIC PAND RETURN USING THE SAME ROUTE. 12.13 KZPRERC2762828 - JOZINI TO INGWAVUMA JOZINI N2 TURN RIGHT INTO P522 BHAMBANANA TURN LEFT INTO P443 TO INGWAVUMA PICK AND DRO AND RETURN USING THE SAME ROUTE. 12.14 KZPRERC2762828 - JOZINI TO INGWAVUMA JOZINI N2 TURN RIGHT INTO P522 TURN LEFT INTO D850 TURN LEFT INTO D1837 TO INGWAVUMA PICK AND DROP AND RETURN USING THE SAME ROUTE. 12.14 KZPRERC2762877 - JOZINI TO NDUMO FROM JOZINI TAXI RANK TO RIGHT INTO P522 BHAMBANANA TURN RIGHT INTO P443 TURN LEFT INTO D435 UP TO NDUMO PICK AND DROP AND RETURN USING THE SAME ROUTE. 12.14 KZPRERC2762827 - JOZINI TO NDUMO FROM JOZINI TAXI RANK TURN RIGHT INTO P522 BHAMBANANA TURN RIGHT INTO P443 TURN LEFT INTO P435 UP TO NDUMO PICK AND DROP AND RETURN WITH PASSENGERS ON THE SAME ROUTE. 12.15 KZPRERC2762967 - JOZINI TO NDUMO FROM JOZINI TAXI RANK TURN LEFT SRAIGHT WITH JOZINI ROAD AND ON N2 TURN LEFT STRAIGHT	12.7		OP ON TH	E SAME HOUTE.
12.8 KZPRERC2762583 - JOZINI TO MAVELA FROM JOZINI TAXI RANK TO MAVELA STORE P2-8 TURN RIGHT INTO P236 TURN LEFT INTO K1823 TO MAVELA PICK AND DROP AND RETURN PICK PROP ON THE SAME ROUTE. 12.9 KZPRERC2762632 - JOZINI TO PONGOLA FROM JOZINI TAXI RANK TO PONGOLA TURN LEFT FROM TAXI RANK STRAIGHT AND TURN RIGHT INTO N2 TO PONGOLA TOWN PICK AND DROP AR ETURN USING THE SAME ROUTE. 12.10 KZPRERC2762681 - JOZINI TO KWASIKHEMELELE FROM JOZINI TAXI RANK TO EKUHLEHLENI LILI FROM JOZINI TAXI RANK TO MANYISENI FROM JOZINI TAXI RANK TO MANYISENI CLINIC JOZINI N2 TURN RIGHT AT BHAMBANANA TURN LEFT INTO P443 TO D1841 TO MANYISENI CLINIC PAND DROP AND RETURN USING THE SAME ROUTE. FROM JOZINI TAXI RANK TO MANYISENI CLINIC JOZINI N2 TURN RIGHT AT BHAMBANANA TURN LEFT INTO P443 TO D1841 TO MANYISENI CLINIC PAND DROP AND RETURN USING THE SAME ROUTE. 12.13 KZPERC2762629 JOZINI TO NIGWAVUMA FROM JOZINI TAXI RANK TO INGWAVUMA FROM JOZINI TAXI RANK TO INGWAVUMA JOZINI N2 TURN RIGHT INTO P522 BHAMBANANA TURN LEFT INTO D443 TO INGWAVUMA PICK AND DROP AND RETURN USING THE SAME ROUTE. 12.14 KZPRERC27626297 JOZINI TO MEMOLITI TO P522 BHAMBANANA TURN LEFT INTO D455 UP TO NDUMO PICK AND DROP AN RETURN WITH TASI RANK TURN RIGHT INTO P522 BHAMBANANA TURN LEFT INTO D455 UP TO NDUMO PICK AND DROP AN RETURN WITH TASIR RANK TURN RIGHT INTO P522 BHAMBANANA TURN RIGHT INTO P443 TURN LEFT INTO D455 UP TO NDUMO PICK AND DROP AN RETURN WITH TASIR RANK TURN RIGHT INTO P522 BHAMBANANA TURN RIGHT INTO P443 TURN LEFT INTO D455 UP TO NDUMO PICK AND DROP AN RETURN WITH TASIR RANK TURN RIGHT INTO P522 BHAMBANANA TURN LEFT STRAIGHT TO H		FROM JOZINI TAXI RANK TO TSHANENI P2-8 TURN RIGHT INTO P236 TUR	IN LEFT IN	O D1823 TO MAVELA PICK AND DROP AND RETURN USING THE
DROP ON THE SAME ROUTE. 12.9 KZPRERC2762632 - JOZINI TO PONGOLA FROM JOZINI TAXI RANK TO PONGOLA TURN LEFT FROM TAXI RANK STRAIGHT AND TURN RIGHT INTO N2 TO PONGOLA TOWN PICK AND DROP A RETURN USING THE SAME ROUTE. 12.10 KZPRERC2762881 - JOZINI TO KWASIKHEMELELE FROM JOZINI TAXI RANK TO KWASIKHEMELELE PICK AND DROP AND RETURN USING THE SAME ROUTE. 12.11 KZPRERC2762730 - JOZINI TO EKUHLEHLENI FROM JOZINI TAXI RANK TO EKUHLEHLENI JOZINI N2 TURN RIGHT P522 BHAMBANANA TURN LEFT P443 TO D1841 TURN LEFT TO D1911 EKUHLEH CLINIC PICK AND DROP AND RETURN USING THE SAME ROUTE. 12.12 KZPRERC2762779 - JOZINI TO MANYISENI FROM JOZINI TAXI RANK TO MANYISENI CLINIC JOZINI N2 TURN RIGHT AT BHAMBANANA TURN LEFT INTO P443 TO D1841 TO MANYISENI CLINIC P AND DROP AND RETURN USING THE SAME ROUTE. 12.13 KZPRERC2762828 - JOZINI TO INGWAVUMA FROM JOZINI TAXI RANK TO INGWAVUMA JOZINI N2 TURN RIGHT INTO P522 BHAMBANANA TURN LEFT INTO P443 TO INGWAVUMA PICK AND DROP AND RETURN USING THE SAME ROUTE. JOZINI TO INGWAVUMA (ALTERNATIVE) FROM JOZINI TAXI RANK TO INGWAVUMA JOZINI N2 TURN RIGHT INTO P522 TURN LEFT INTO D850 TURN LEFT INTO D1837 TO INGWAVUMA PICK AND DROP AND RETURN USING THE SAME ROUTE. 12.14 KZPRERC2762927 - JOZINI TO NDUMO FROM JOZINI TAXI RANK TURN RIGHT INTO P522 BHAMBANANA TURN RIGHT INTO P443 TURN LEFT INTO D1837 TO INGWAVUMA PICK AND DROP AND RETURN USING THE SAME ROUTE. 12.14 KZPRERC2762927 - JOZINI TO NDUMO FROM JOZINI TAXI RANK TURN RIGHT INTO P522 BHAMBANANA TURN RIGHT INTO P443 TURN LEFT INTO P435 UP TO NDUMO PICK AND DROP AN RETURN WITH PASSENGERS ON THE SAME ROUTE. 12.16 KZPRERC2762926 - JOZINI TO HLUHLUWE FROM JOZINI TAXI RANK TURN LEFT SRAIGHT WITH JOZINI ROAD AND ON N2 TURN LEFT STRAIGHT TO HLUHLUWE TAXI RANK AND RETURN WITH PASSENGERS USING THE SAME ROUTE.	12.8			
FROM JOZINI TAXI RANK TO PONGOLA TURN LEFT FROM TAXI RANK STRAIGHT AND TURN RIGHT INTO N2 TO PONGOLA TOWN PICK AND DROP A RETURN USING THE SAME ROUTE. 12.10 KZPRERC2762681 - JOZINI TO KWASIKHEMELELE JOZINI N2 TURN RIGHT P522 TURN RIGHT INTO P449 LEFT D9 TURN D1834 AND GO STRAIGHT TO KWASIKHEMELELE PICK AND DROP AND RETURN USING THE SAME ROUTE. 12.11 KZPRERC2762730 - JOZINI TO EKUHLEHLENI JOZINI N2 TURN RIGHT P522 BHAMBANANA TURN LEFT P443 TO D1841 TURN LEFT TO D1911 EKUHLEH CLINIC PICK AND DROP AND RETURN USING THE SAME ROUTE. 12.12 KZPRERC2762779 - JOZINI TO MANYISENI FROM JOZINI TAXI RANK TO MANYISENI CLINIC JOZINI N2 TURN RIGHT AT BHAMBANANA TURN LEFT INTO P443 TO D1841 TO MANYISENI CLINIC PAND DROP AND RETURN USING THE SAME ROUTE. 12.13 KZPRERC2762828 - JOZINI TO INGWAVUMA FROM JOZINI TAXI RANK TO INGWAVUMA JOZINI N2 TURN RIGHT INTO P522 BHAMBANANA TURN LEFT INTO P443 TO INGWAVUMA PICK AND DROP AND RETURN USING THE SAME ROUTE. 12.13 JOZINI TO INGWAVUMA (ALTERNATIVE) FROM JOZINI TAXI RANK TO INGWAVUMA JOZINI N2 TURN RIGHT INTO P522 BHAMBANANA TURN LEFT INTO D443 TO INGWAVUMA PICK AND DROP AND RETURN USING THE SAME ROUTE. 12.14 KZPRERC276277 - JOZINI TO NDUMO FROM JOZINI TAXI RANK TURN RIGHT INTO P522 TURN RIGHT INTO P522 TURN LEFT INTO D443 TURN LEFT INTO D1837 TO INGWAVUMA PICK AND DROP AND RETURN USING THE SAME ROUTE. 12.14 KZPRERC2762975 - JOZINI TO NDUMO FROM JOZINI TAXI RANK TURN RIGHT INTO P522 BHAMBANANA TURN RIGHT INTO P443 TURN LEFT INTO P435 UP TO NDUMO PICK AND DROP AN RETURN WITH PASSENGERS ON THE SAME ROUTE. 12.16 KZPRERC2762976 - JOZINI TO HLUHLUWE FROM JOZINI TAXI RANK TURN LEFT SRAIGHT WITH JOZINI ROAD AND ON N2 TURN LEFT STRAIGHT TO HLUHLUWE TAXI RANK AND RETURN WITH PASSENGERS USING THE SAME ROUTE. 12.16 KZPRERC2762975 - JOZINI TO MTUBATUBA		FROM JOZINI TAXI RANK TO MAVELA STORE P2-8 TURN RIGHT INTO P230 DROP ON THE SAME ROUTE.	6 TURN LE	FT INTO K1823 TO MAVELA PICK AND DROP AND RETURN PICK AND
RETURN USING THE SAME ROUTE. 12.10 KZPRERC2762681 - JOZINI TO KWASIKHEMELELE FROM JOZINI TAXI RANK TO KWASIKHEMELELE JOZINI N2 TURN RIGHT P522 TURN RIGHT INTO P449 LEFT D9 TURN D1834 AND GO STRAIGHT TO KWASIKHEMELELE PICK AND DROP AND RETURN USING THE SAME ROUTE. 12.11 KZPRERC2762730 - JOZINI TO EKUHLEHLENI JOZINI N2 TURN RIGHT P522 BHAMBANANA TURN LEFT P443 TO D1841 TURN LEFT TO D1911 EKUHLEH CLINIC PICK AND DROP AND RETURN USING THE SAME ROUTE. 12.12 KZPRERC2762779 - JOZINI TO MANYISENI FROM JOZINI TAXI RANK TO MANYISENI CLINIC JOZINI N2 TURN RIGHT AT BHAMBANANA TURN LEFT INTO P443 TO D1841 TO MANYISENI CLINIC P AND DROP AND RETURN USING THE SAME ROUTE. 12.13 KZPRERC2762828 - JOZINI TO INGWAVUMA FROM JOZINI TAXI RANK TO INGWAVUMA JOZINI N2 TURN RIGHT INTO P522 BHAMBANANA TURN LEFT INTO P443 TO INGWAVUMA PICK AND DROP AND RETURN USING THE SAME ROUTE. JOZINI TO INGWAVUMA (ALTERNATIVE) FROM JOZINI TAXI RANK TURN RIGHT INTO P522 TURN RIGHT INTO P522 TURN LEFT INTO D850 TURN LEFT INTO D1837 TO INGWAVUMA PICK AND DROP AND RETURN USING THE SAME ROUTE. 12.14 KZPRERC2762877 - JOZINI TO NDUMO FROM JOZINI TAXI RANK TURN RIGHT INTO P522 BHAMBANANA TURN RIGHT INTO P443 TURN LEFT INTO D1837 TO INGWAVUMA PICK AND DROP AND RETURN USING THE SAME ROUTE. 12.14 KZPRERC2762877 - JOZINI TO NDUMO FROM JOZINI TAXI RANK TURN RIGHT INTO P522 BHAMBANANA TURN RIGHT INTO P443 TURN LEFT INTO P435 UP TO NDUMO PICK AND DROP AN RETURN WITH PASSENGERS ON THE SAME ROUTE. 12.15 KZPRERC2762976 - JOZINI TO HLUHLUWE FROM JOZINI TAXI RANK TURN LEFT SRAIGHT WITH JOZINI ROAD AND ON N2 TURN LEFT STRAIGHT TO HLUHLUWE TAXI RANK AND RETURN WITH PASSENGERS USING THE SAME ROUTE.	12.9	KZPRERC2762632 - JOZINI TO PONGOLA		
FROM JOZINI TAXI RANK TO KWASIKHEMELELE JOZINI N2 TURN RIGHT P522 TURN RIGHT INTO P449 LEFT D9 TURN D1834 AND GO STRAIGHT TO KWASIKHEMELELE PICK AND DROP AND RETURN USING THE SAME ROUTE. 12.11 KZPRERCZ762730 - JOZINI TO EKUHLEHLENI FROM JOZINI TAXI RANK TO EKUHLEHLENI JOZINI N2 TURN RIGHT P522 BHAMBANANA TURN LEFT P443 TO D1841 TURN LEFT TO D1911 EKUHLEH CLINIC PICK AND DROP AND RETURN USING THE SAME ROUTE. 12.12 KZPRERCZ762779 - JOZINI TO MANYISENI FROM JOZINI TAXI RANK TO MANYISENI CLINIC JOZINI N2 TURN RIGHT AT BHAMBANANA TURN LEFT INTO P443 TO D1841 TO MANYISENI CLINIC PAND DROP AND RETURN USING THE SAME ROUTE. 12.13 KZPRERCZ762828 - JOZINI TO INGWAVUMA FROM JOZINI TAXI RANK TO INGWAVUMA JOZINI N2 TURN RIGHT INTO P522 BHAMBANANA TURN LEFT INTO P443 TO INGWAVUMA PICK AND DRO AND RETURN USING THE SAME ROUTE. JOZINI TO INGWAVUMA (ALTERNATIVE) FROM JOZINI TAXI RANK TURN RIGHT INTO P522 TURN RIGHT INTO P522 TURN LEFT INTO D850 TURN LEFT INTO D1837 TO INGWAVUMA PICK AND DRO AND RETURN USING THE SAME ROUTE. 12.14 KZPRERCZ762877 - JOZINI TO NDUMO FROM JOZINI TAXI RANK TURN RIGHT INTO P522 BHAMBANANA TURN RIGHT INTO P443 TURN LEFT INTO D435 UP TO NDUMO PICK AND DROP AND RETURN WITH PASSENGERS ON THE SAME ROUTE. 12.15 KZPRERCZ762926 - JOZINI TO HLUHLUWE FROM JOZINI TAXI RANK TURN LEFT SRAIGHT WITH JOZINI ROAD AND ON N2 TURN LEFT STRAIGHT TO HLUHLUWE TAXI RANK AND RETURN WITH PASSENGERS USING THE SAME ROUTE.			raight an	D TURN RIGHT INTO N2 TO PONGOLA TOWN PICK AND DROP AND
 KWASIKHEMELELE PICK AND DROP AND RETURN USING THE SAME ROUTE. 12.11 KZPRERC2762730 - JOZINI TO EKUHLEHLENI FROM JOZINI TAXI RANK TO EKUHLEHLENI JOZINI N2 TURN RIGHT P522 BHAMBANANA TURN LEFT P443 TO D1841 TURN LEFT TO D1911 EKUHLEH CLINIC PICK AND DROP AND RETURN USING THE SAME ROUTE. 12.12 KZPRERC2762779 - JOZINI TO MANYISENI CLINIC JOZINI N2 TURN RIGHT AT BHAMBANANA TURN LEFT INTO P443 TO D1841 TO MANYISENI CLINIC PAND DROP AND RETURN USING THE SAME ROUTE. 12.13 KZPRERC2762828 - JOZINI TO INGWAVUMA FROM JOZINI TAXI RANK TO INGWAVUMA JOZINI N2 TURN RIGHT INTO P522 BHAMBANANA TURN LEFT INTO P443 TO INGWAVUMA PICK AND DRO AND RETURN USING THE SAME ROUTE. JOZINI TO INGWAVUMA (ALTERNATIVE) FROM JOZINI TAXI RANK TURN RIGHT INTO P522 TURN RIGHT INTO P522 TURN LEFT INTO D850 TURN LEFT INTO D1837 TO INGWAVUMA PICK AND DROP AND RETURN USING THE SAME ROUTE. 12.14 KZPRERC2762877 - JOZINI TO NDUMO FROM JOZINI TAXI RANK TURN RIGHT INTO P522 BHAMBANANA TURN RIGHT INTO P443 TURN LEFT INTO P435 UP TO NDUMO PICK AND DROP AN RETURN WITH PASSENGERS ON THE SAME ROUTE. 12.15 KZPRERC276296 - JOZINI TO HLUHLUWE FROM JOZINI TAXI RANK TURN LEFT SRAIGHT WITH JOZINI ROAD AND ON N2 TURN LEFT STRAIGHT TO HLUHLUWE TAXI RANK AND RETURN WITH PASSENGERS USING THE SAME ROUTE. 12.16 KZPRERC2762975 - JOZINI TO MTUBATUBA 	12.10	KZPRERC2762681 - JOZINI TO KWASIKHEMELELE		
12.11 KZPRERC2762730 - JOZINI TO EKUHLEHLENI FROM JOZINI TAXI RANK TO EKUHLEHLENI JOZINI N2 TURN RIGHT P522 BHAMBANANA TURN LEFT P443 TO D1841 TURN LEFT TO D1911 EKUHLEH CLINIC PICK AND DROP AND RETURN USING THE SAME ROUTE. 12.12 KZPRERC2762779 - JOZINI TO MANYISENI FROM JOZINI TAXI RANK TO MANYISENI CLINIC JOZINI N2 TURN RIGHT AT BHAMBANANA TURN LEFT INTO P443 TO D1841 TO MANYISENI CLINIC P AND DROP AND RETURN USING THE SAME ROUTE. 12.13 KZPRERC2762828 - JOZINI TO INGWAVUMA FROM JOZINI TAXI RANK TO INGWAVUMA JOZINI N2 TURN RIGHT INTO P522 BHAMBANANA TURN LEFT INTO P443 TO INGWAVUMA PICK AND DRO AND RETURN USING THE SAME ROUTE. JOZINI TO INGWAVUMA (ALTERNATIVE) FROM JOZINI TAXI RANK TURN RIGHT INTO P522 TURN RIGHT INTO P522 TURN LEFT INTO D850 TURN LEFT INTO D1837 TO INGWAVUMA PICK AND DROP AND RETURN USING THE SAME ROUTE. 12.14 KZPRERC2762877 - JOZINI TO NDUMO FROM JOZINI TAXI RANK TURN RIGHT INTO P522 BHAMBANANA TURN RIGHT INTO P443 TURN LEFT INTO P435 UP TO NDUMO PICK AND DROP AN RETURN WITH PASSENGERS ON THE SAME ROUTE. 12.15 KZPRERC2762926 - JOZINI TO HLUHLUWE FROM JOZINI TAXI RANK TURN LEFT SRAIGHT WITH JOZINI ROAD AND ON N2 TURN LEFT STRAIGHT TO HLUHLUWE TAXI RANK AND RETURN WITH PASSENGERS USING THE SAME ROUTE.				RIGHT INTO P449 LEFT D9 TURN D1834 AND GO STRAIGHT TO
CLINIC PICK AND DROP AND RETURN USING THE SAME ROUTE. 12.12 KZPRERC2762779 - JOZINI TO MANYISENI FROM JOZINI TAXI RANK TO MANYISENI CLINIC JOZINI N2 TURN RIGHT AT BHAMBANANA TURN LEFT INTO P443 TO D1841 TO MANYISENI CLINIC P AND DROP AND RETURN USING THE SAME ROUTE. 12.13 KZPRERC2762828 - JOZINI TO INGWAVUMA FROM JOZINI TAXI RANK TO INGWAVUMA JOZINI N2 TURN RIGHT INTO P522 BHAMBANANA TURN LEFT INTO P443 TO INGWAVUMA PICK AND DRO AND RETURN USING THE SAME ROUTE. JOZINI TO INGWAVUMA (ALTERNATIVE) FROM JOZINI TAXI RANK TURN RIGHT INTO P522 TURN RIGHT INTO P522 TURN LEFT INTO D850 TURN LEFT INTO D1837 TO INGWAVUMA PICK AND DROP AND RETURN USING THE SAME ROUTE. 12.14 KZPRERC2762877 - JOZINI TO NDUMO FROM JOZINI TAXI RANK TURN RIGHT INTO P522 BHAMBANANA TURN RIGHT INTO P443 TURN LEFT INTO P435 UP TO NDUMO PICK AND DROP AN RETURN WITH PASSENGERS ON THE SAME ROUTE. 12.15 KZPRERC2762926 - JOZINI TO HLUHLUWE FROM JOZINI TAXI RANK TURN LEFT SRAIGHT WITH JOZINI ROAD AND ON N2 TURN LEFT STRAIGHT TO HLUHLUWE TAXI RANK AND RETURN WITH PASSENGERS USING THE SAME ROUTE.	12.11			
FROM JOZINI TAXI RANK TO MANYISENI CLINIC JOZINI N2 TURN RIGHT AT BHAMBANANA TURN LEFT INTO P443 TO D1841 TO MANYISENI CLINIC PAND DROP AND RETURN USING THE SAME ROUTE. 12.13 KZPRERC2762828 - JOZINI TO INGWAVUMA FROM JOZINI TAXI RANK TO INGWAVUMA JOZINI N2 TURN RIGHT INTO P522 BHAMBANANA TURN LEFT INTO P443 TO INGWAVUMA PICK AND DROPAND RETURN USING THE SAME ROUTE. JOZINI TO INGWAVUMA (ALTERNATIVE) FROM JOZINI TAXI RANK TURN RIGHT INTO P522 TURN RIGHT INTO P522 TURN LEFT INTO D850 TURN LEFT INTO D1837 TO INGWAVUMA PICK AND DROPAND RETURN USING THE SAME ROUTE. 12.14 KZPRERC2762877 - JOZINI TO NDUMO FROM JOZINI TAXI RANK TURN RIGHT INTO P522 BHAMBANANA TURN RIGHT INTO P443 TURN LEFT INTO P435 UP TO NDUMO PICK AND DROPAN RETURN WITH PASSENGERS ON THE SAME ROUTE. 12.15 KZPRERC2762926 - JOZINI TO HLUHLUWE FROM JOZINI TAXI RANK TURN LEFT SRAIGHT WITH JOZINI ROAD AND ON N2 TURN LEFT STRAIGHT TO HLUHLUWE TAXI RANK AND RETURN WITH PASSENGERS USING THE SAME ROUTE.			BHAMBANA	NA TURN LEFT P443 TO D1841 TURN LEFT TO D1911 EKUHLEHLENI
AND DROP AND RETURN USING THE SAME ROUTE. 12.13 KZPRERC2762828 - JOZINI TO INGWAVUMA FROM JOZINI TAXI RANK TO INGWAVUMA JOZINI N2 TURN RIGHT INTO P522 BHAMBANANA TURN LEFT INTO P443 TO INGWAVUMA PICK AND DRO AND RETURN USING THE SAME ROUTE. JOZINI TO INGWAVUMA (ALTERNATIVE) FROM JOZINI TAXI RANK TURN RIGHT INTO P522 TURN RIGHT INTO P522 TURN LEFT INTO D850 TURN LEFT INTO D1837 TO INGWAVUMA PICK AND DROP AND RETURN USING THE SAME ROUTE. 12.14 KZPRERC2762877 - JOZINI TO NDUMO FROM JOZINI TAXI RANK TURN RIGHT INTO P522 BHAMBANANA TURN RIGHT INTO P443 TURN LEFT INTO P435 UP TO NDUMO PICK AND DROP AN RETURN WITH PASSENGERS ON THE SAME ROUTE. 12.15 KZPRERC2762926 - JOZINI TO HLUHLUWE FROM JOZINI TAXI RANK TURN LEFT SRAIGHT WITH JOZINI ROAD AND ON N2 TURN LEFT STRAIGHT TO HLUHLUWE TAXI RANK AND RETURN WITH PASSENGERS USING THE SAME ROUTE.	12.12	KZPRERC2762779 - JOZINI TO MANYISENI		
12.13 KZPRERC2762828 - JOZINI TO INGWAVUMA FROM JOZINI TAXI RANK TO INGWAVUMA JOZINI N2 TURN RIGHT INTO P522 BHAMBANANA TURN LEFT INTO P443 TO INGWAVUMA PICK AND DRO AND RETURN USING THE SAME ROUTE. JOZINI TO INGWAVUMA (ALTERNATIVE) FROM JOZINI TAXI RANK TURN RIGHT INTO P522 TURN RIGHT INTO P522 TURN LEFT INTO D850 TURN LEFT INTO D1837 TO INGWAVUMA PICK AND DROP AND RETURN USING THE SAME ROUTE. 12.14 KZPRERC2762877 - JOZINI TO NDUMO FROM JOZINI TAXI RANK TURN RIGHT INTO P522 BHAMBANANA TURN RIGHT INTO P443 TURN LEFT INTO P435 UP TO NDUMO PICK AND DROP AN RETURN WITH PASSENGERS ON THE SAME ROUTE. 12.15 KZPRERC2762926 - JOZINI TO HLUHLUWE FROM JOZINI TAXI RANK TURN LEFT SRAIGHT WITH JOZINI ROAD AND ON N2 TURN LEFT STRAIGHT TO HLUHLUWE TAXI RANK AND RETURN WITH PASSENGERS USING THE SAME ROUTE. 12.16 KZPRERC2762975 - JOZINI TO MTUBATUBA			Т ВНАМВА	NANA TURN LEFT INTO P443 TO D1841 TO MANYISENI CLINIC PICK
AND RETURN USING THE SAME ROUTE. JOZINI TO INGWAVUMA (ALTERNATIVE) FROM JOZINI TAXI RANK TURN RIGHT INTO P522 TURN RIGHT INTO P522 TURN LEFT INTO D850 TURN LEFT INTO D1837 TO INGWAVUMA PICK AND DROP AND RETURN USING THE SAME ROUTE. 12.14 KZPRERC2762877 - JOZINI TO NDUMO FROM JOZINI TAXI RANK TURN RIGHT INTO P522 BHAMBANANA TURN RIGHT INTO P443 TURN LEFT INTO P435 UP TO NDUMO PICK AND DROP AN RETURN WITH PASSENGERS ON THE SAME ROUTE. 12.15 KZPRERC2762926 - JOZINI TO HLUHLUWE FROM JOZINI TAXI RANK TURN LEFT SRAIGHT WITH JOZINI ROAD AND ON N2 TURN LEFT STRAIGHT TO HLUHLUWE TAXI RANK AND RETURN WITH PASSENGERS USING THE SAME ROUTE. 12.16 KZPRERC2762975 - JOZINI TO MTUBATUBA	12.13			
FROM JOZINI TAXI RANK TURN RIGHT INTO P522 TURN RIGHT INTO P522 TURN LEFT INTO D850 TURN LEFT INTO D1837 TO INGWAVUMA PICK AND DROP AND RETURN USING THE SAME ROUTE. 12.14 KZPRERC2762877 - JOZINI TO NDUMO FROM JOZINI TAXI RANK TURN RIGHT INTO P522 BHAMBANANA TURN RIGHT INTO P443 TURN LEFT INTO P435 UP TO NDUMO PICK AND DROP AN RETURN WITH PASSENGERS ON THE SAME ROUTE. 12.15 KZPRERC2762926 - JOZINI TO HLUHLUWE FROM JOZINI TAXI RANK TURN LEFT SRAIGHT WITH JOZINI ROAD AND ON N2 TURN LEFT STRAIGHT TO HLUHLUWE TAXI RANK AND RETURN WITH PASSENGERS USING THE SAME ROUTE. 12.16 KZPRERC2762975 - JOZINI TO MTUBATUBA			522 BHAME	ANANA TURN LEFT INTO P443 TO INGWAVUMA PICK AND DROP
DROP AND RETURN USING THE SAME ROUTE. 12.14 KZPRERC2762877 - JOZINI TO NDUMO FROM JOZINI TAXI RANK TURN RIGHT INTO P522 BHAMBANANA TURN RIGHT INTO P443 TURN LEFT INTO P435 UP TO NDUMO PICK AND DROP AN RETURN WITH PASSENGERS ON THE SAME ROUTE. 12.15 KZPRERC2762926 - JOZINI TO HLUHLUWE FROM JOZINI TAXI RANK TURN LEFT SRAIGHT WITH JOZINI ROAD AND ON N2 TURN LEFT STRAIGHT TO HLUHLUWE TAXI RANK AND RETURN WITH PASSENGERS USING THE SAME ROUTE. 12.16 KZPRERC2762975 - JOZINI TO MTUBATUBA		JOZINI TO INGWAVUMA (ALTERNATIVE)		
12.14 KZPRERC2762877 - JOZINI TO NDUMO FROM JOZINI TAXI RANK TURN RIGHT INTO P522 BHAMBANANA TURN RIGHT INTO P443 TURN LEFT INTO P435 UP TO NDUMO PICK AND DROP AN RETURN WITH PASSENGERS ON THE SAME ROUTE. 12.15 KZPRERC2762926 - JOZINI TO HLUHLUWE FROM JOZINI TAXI RANK TURN LEFT SRAIGHT WITH JOZINI ROAD AND ON N2 TURN LEFT STRAIGHT TO HLUHLUWE TAXI RANK AND RETURN WITH PASSENGERS USING THE SAME ROUTE. 12.16 KZPRERC2762975 - JOZINI TO MTUBATUBA			TURN LEF	T INTO D850 TURN LEFT INTO D1837 TO INGWAVUMA PICK AND
RETURN WITH PASSENGERS ON THE SAME ROUTE. 12.15 KZPRERC2762926 - JOZINI TO HLUHLUWE FROM JOZINI TAXI RANK TURN LEFT SRAIGHT WITH JOZINI ROAD AND ON N2 TURN LEFT STRAIGHT TO HLUHLUWE TAXI RANK AND RETURN WITH PASSENGERS USING THE SAME ROUTE. 12.16 KZPRERC2762975 - JOZINI TO MTUBATUBA	12.14			
12.15 KZPRERC2762926 - JOZINI TO HLUHLUWE FROM JOZINI TAXI RANK TURN LEFT SRAIGHT WITH JOZINI ROAD AND ON N2 TURN LEFT STRAIGHT TO HLUHLUWE TAXI RANK AND RETURN WITH PASSENGERS USING THE SAME ROUTE. 12.16 KZPRERC2762975 - JOZINI TO MTUBATUBA		FROM JOZINI TAXI RANK TURN RIGHT INTO P522 BHAMBANANA TURN RIG	GHT INTO	P443 TURN LEFT INTO P435 UP TO NDUMO PICK AND DROP AND
PASSENGERS USING THE SAME ROUTE. 12.16 KZPRERC2762975 - JOZINI TO MTUBATUBA	12.15			
			N N2 TURN	LEFT STRAIGHT TO HLUHLUWE TAXI RANK AND RETURN WITH
FROM JOZINI TO MTUBATUBA TAXI RANK USING EAGLE TURN LEFT ON N2 TURN LEFT INTO R102 TO MTUBATUBA AND RETURN WITH PASSENGE	12.16	KZPRERC2762975 - JOZINI TO MTUBATUBA		
USING THE SAME ROUTE.			N2 TURN LE	FT INTO R102 TO MTUBATUBA AND RETURN WITH PASSENGER



LGKZNG12-2019-JUN

	3300	Province of KwaZulu-Natal	ALGION. ALL
12.17	KZPRERC276302	4 - JOZINI TO EMPANGENI	
	P475 STRAIGHT	XI RANK TURN LEFT INTO P522 TURN LEFT INTO N2 STRAIGHT PASS HLUHLUWE, MTU AND TURN LEFT INTO MAIN ROAD THEN TURN RIGHT INTO TANNER ROAD UP TO B-RA SING THE SAME ROUTE.	
12.18	KZPRERC276307	3 - JOZINI TO MKHUZE	
	FROM JOZINI TAX USING THE SAME	XI RANK LEFT INTO N2 TAKE LEFT INTO KINGFISH LEFT INTO KLEBE UP TO MKHUZE T. E ROUTE.	AXI RANK AND RETURN WITH PASSENGERS
12.19	KZPRERC276312	2 - JOZINI TO KWANGWANASE	
		XI RANK TURN RIGHT INTO P522 IN T-JUCTION TURN RIGHT INTO P443 STRAIGHT TO R SING THE SAME ROUTE.	(WANGWANASE TAXI RANK AND RETURN WITH
12.20	KZPRERC276317	1 - JOZINI TO CALTONVILLE	
	N17 TURN RIGHT	XI RANK TURN LEFT INTO P522, TURN RIGHT INTO N2 STRAIGHT PASS PONGOLA STR. FINTO N3 STRAIGHT, TURN LEFT INTO R29 STRAIGHT PASS KLERSDORP THEN TURN I ASSENGERS USING THE SAME ROUTE.	
12.21	KZPRERC276322	0 - JOZINI TO JOHANNESBURG	
	MURRAY STREET VOORTREKKER T N3 STRAIGHT, TU	XI RANK TURN LEFT INTO P522 TURN RIGHT INTO N2 STRAIGHT INTO PONGOLA, PIET T R29 TO BETHAL, TRICHARD, KINROSE DEVON SPRINGS, TURN RIGHT R51, PAUL KRU TO BENONI RANK, TURN LEFT TO R21 TO BOKSBURG TURN RIGHT TO R29, OR ERMEL JRN RIGHT INTO M2, TURN LEFT INTO RISSIK AND THEN TURN RIGHT DEVILLIERS TO FT TO WOLMARANE TURN LEFT HARRISSON TURN LEFT DEVILLIERS TO PARK CITY AI	JGER HOOFWEG, TURN LEFT TO O JOIN N17 STRAIGHT THEN TURN RIGHT INTO PARK CITY AND RETURN OR TURN TO JOE
	JOZINI TO JOHAN	NNESBURG (ALTERNATIVE)	
	THEN TURN RIGH VYFDELAAN R29 RANK TURN TO F	XI RANK TURN LEFT INTO P522 TURN RIGHT INTO N2 STRAIGHT INTO PONGOLA, PIET HT R11, TURN LEFT TO MURRAY STREET R29 TO BETHAL, TRICHARD, KINROSE ALENE, TURN RIGHT R51PAUL KRUGER HOOFWEG TURN LEFT TO BENONI R29 TURN LEFT TO PIANTATION STREET M2, TURN LEFT TO RISSIK TURN RIGHT DEVILLIES TO PARK CITY FFT TO WOLMARNE AND TURN LEFT HARRISSION TO DE VILLIES TO PARK CITY IN JOH E ROUTES.	ORA AND SPRINGS N17 TURN RIGHT TO VOORTREKKER STRAIGHT TO BENONI TAXI I IN JOHANNESBURG OR TURN LEFT JOE
12.22	KZPRERC276326	9 - JOZINI TO ULUNDI	
		XI RANK TURN LEFT INTO P522 TURN LEFT INTO N2 THEN TURN RIGHT INTO R618, TUI ESS MAGOGO UP TO ULUNDI TAXI RANK DROP OFF AND RETURN WITH PASSENGERS	
12.23	KZPRERC276331	8 - JOZINI TO NONGOMA	
		XI RANK TURN LEFT INTO P522, TURN LEFT ON N2 THEN TURN RIGHT INTO R618, TUR RETURN WITH PASSENGERS USING THE SAME ROUTE.	N RIGHT INTO R66 UP TO NONGOMA TAXI RANK
12.24	KZPRERC276336	7 - JOZINI TO HLABISA	
		XI RANK TURN LEFT INTO P522, TURN LEFT INTO N2 THEN TURN RIGHT INTO P450 UP ASSENGERS USING THE SAME ROUTE.	TO HLABISA TAXI RANK DROP OFF AND
12.25	KZPRERC276341	6 - JOZINI TO GOLELA	
		XI RANK TURN LEFT INTO P522, TURN RIGHT INTO N2 AND TURN RIGHT INTO NO NAMI THE SAME ROUTE.	E ROAD GRAVELL ROAD UP TO GOLELA AND
12.26	KZPRERC276346	5 - JOZINI TO STANGER	
		XI RANK TURN LEFT INTO P522, TURN RIGHT INTO N2 STRAIGHT THEN TURN LEFT INT STANGER TAXI RANK AND RETURN WITH PASSENGERS USING THE SAME ROUTE.	O NO NAME ROAD AND TURN LEFT INTO
12.27	KZPRERC276351	4 - JOZINI TO MABIBI	
		XI RANK TURN RIGHT INTO P532, TURN RIGHT INTO P449 AND TURN LEFT INTO D9, TU THE SAME ROUTE.	RN RIGHT INTO 1850 UP TO MABIBI AND
12.28	KZPRERC276356	3 - JOZINI TO EBUHLENI	
		XI RANK TURN LEFT INTO P522 TURN LEFT INTO N2 THEN TURN LEFT INTO R618, TURI 312 PICK AND DROP UP TO EBUHLENI AND RETURN USING THE SAME ROUTE.	N LEFT INTO D180, TURN RIGHT INTO D240,
12.29	KZPRERC276361	2 - JOZINI TO MASHAVANE	
		XI RANK TURN RIGHT INTO P522 GO STRAIGHT UP TO T-JUNCTION THEN TURN LEFT I EK AND DROP AND RETURN WITH PASSENGERS USING THE SAME ROUTE.	NTO P443, TURN RIGHT INTO P1842 UP TO
12.30	KZPRERC276366	1 - JOZINI TO MANGQUNGUBEZANA	
		XI RANK TURN LEFT INTO P522, TURN LEFT INTO N2 THEN TURN LEFT INTO KING FISH O MANGQUNGUBEZANA PICK AND DROP AND RETURN USING THE SAME ROUTE WITI	
12.31	KZPRERC276371	0 - JOZINI TO BIVA KLEBE	
	BIZA PICK AND D	XI RANK TURN RIGHT INTO P522, TURN RIGHT INTO P449 THEN TURN LEFT INTO D9, T PROP AND RETURN USING THE SAME ROUTE.	URN RIGHT INTO D21 AND GO STRAIGHT UP TO
12.32	KZPRERC276375	9 - JOZINI TO MANABA	
		XI RANK TURN RIGHT INTO P522 TURN RIGHT INTO P449 THEN TURN LEFT INTO D9, TU PICK AND DROP AND RETURN USING THE SAME ROUTE AND RETURN WITH PASSENC	
12.33	KZPRERC276380	8 - JOZINI TO MKHONJENI	
		XI RANK TURN RIGHT INTO P522, TURN RIGHT INTO P449 THEN TURN LEFT INTO D9 ST CK WITH PASSENGERS.	TRAIGHT UP TO MKHONJANENI PICK AND DROP



LGKZNG12-2019-JUN REGION: ALL

12.34	KZPRERC2763857 - JOZINI TO GERMISTON
	FROM JOZINI TAXI RANK TURN LEFT INTO P522 TURN RIGHT INTO N2 PASS PONGOLA, PIET RETIEF, ERMELO JOIN N17 TURN RIGHT INTO R29 PASS BETHAL TRICHARD, KINROSS, LEANDRA JOIN R51 PAUL KRUGER HOUFWEG, TURN LEFT INTO R21 VOORTREKKER PASS BENONI TURN LEFT INTO R21 UP TO GERMISTONE TAXI RANK AND RETURN USING THE SAME ROUTE WITH PASSENGERS.
12.35	KZPRERC2763906 - JOZINI TO NQUTSHINI
	FROM JOZINI TAXI RANK TURN LEFT INTO P522, TURN RIGHT INTO N2 TURN LEFT INTO ZULUNYANA THEN LEFT INTO R22, TURN RIGHT INTO D675 UP TO NQUTSHINI PICK AND DROP AND RETURN USING THE SAME ROUTE.
12.36	KZPRERC2763955 - JOZINI TO VRYHEID
	FROM JOZINI TAXI RANK TURN LEFT INTO P522, TURN RIGHT INTO N2, TURN LEFT INTO R69, TURN LEFT INTO R66 THEN TURN RIGHT AT TOTAL GARAGE UP TO VRYHEID TAXI RANK DROP OFF AND RETURN BACK WITH PASSENGERS USING THE SAME ROUTE.
12.37	KZPRERC2764004 - JOZINI TO DURBAN
	FROM JOZINI TAXI RANK TURN LEFT INTO P522, TURN LEFT INTO N2 PASS MKHUZE, HLUHLUWE, MTUBATUBA, RICHARDS BAY TURN RIGHT TO EMPANGENI, MTHUNZINI, GINGINDLOVU, STANGER, UMHLALI, SHAKASKRAAL, TONGAAT, VERULAM, MOUNT EDGECOMBE, AVOCA TO DURBAN AND RETURN WITH PASSENGERS USING THE SAME ROUTE.
12.38	KZPRERC2764053 - JOZINI TO KLERKDORP
	FROM JOZINI TAXI RANK TURN LEFT INTO P522, TURN RIGHT INTO N2 STRAIGHT TO PONGOLA, PIET RETIEF, ERMELO TURN RIGHT TO R23, TURN LEFT TO R21, TURN RIGHT TO R11, TURN LEFT TO MURRAY STREET, R29 TO BETHAL TURN LEFT TO R29 TRIOCHARD, KINROSE ALEXANDRA TURN LEFT TO R50, TURN RIGHT TO N17, TURN LEFT N3 TURN LEFT TO N12, TURN LEFT TO UNDERSON DROP OFF AND RETURN WITH PASSENGERS USING THE SAME ROUTE.
12.39	KZPRERC2764102 - JOZINI TO WELKOM
	FROM JOZINI TAXI RANK TURN LEFT INTO P522 TURN RIGHT INTO N2 STRAIGHT INTO PONGOLA, PIET RETIEF TURN RIGHT TO R23, TURN LEFT R21 THEN TURN RIGHT R11, TURN LEFT TO MURRAY STREET R29 TO BETHAL, TRICHARD, KINROSS, ALENDRA, DEVON, SPRING N17 TURN LEFT TO N3 THEN TURN LEFT TO N12 CALTONVILLE, POTCHEFSTROOM TO WELKOM TAXI RANK DROP OFF AND RETURN WITH PASSENGERS USING THE SAME ROUTE.
12.40	KZPRERC2764151 - JOZINI TO NDONSA
	FROM JOZINI TAXI RANK TURN RIGHT INTO P522 TURN RIGHT TO P449 PICK AND DROP AND RETURN USING THE SAME ROUTE PICK AND DROP.
12.41	KZPRERC2764200 - JOZINI TO MABUYAKHULU
	FROM JOZINI TAXI RANK TURN RIGHT INTO P522 TURN LEFT TO P443 TO MABUYAKHULU PICK AND DROP AND RETURN ON THE SAME ROUTE.
12.42	KZPRERC2764249 - JOZINI TO EKUKHANYENI
	FROM JOZINI TAXI RANK TURN RIGHT INTO P522, TURN LEFT INTO P443 STRAIGHT UP TO BHAMBANANA TURN RIGHT TO D1842 PICK AND DROP AND RETURN ON THE SAME ROUTE.
12.43	KZPRERC2764298 - JOZINI TO EMANYISENI
	FROM JOZINI TAXI RANK TURN RIGHT INTO P522 TURN LEFT INTO P443 TO D1841 MANYISENI CLINIC AND RETURN WITH THE SAME ROUTE PICK AND DROP.
12.44	KZPRERC2764347 - JOZINI TO BHAMBANANI
	FROM JOZINI TAXI RANK TURN RIGHT INTO P522 STRAIGHT TURN LEFT INTO P443 BHAMBANANI THEN RIGHT INTO D2375 UP TO BHAMBANANI PICK AND DROP AND RETURN WITH PASSENGERS USING THE SAME ROUTE.
12.45	KZPRERC2764396 - JOZINI TO JOZINI MALL
	FROM JOZINI TAXI RANK TURN RIGHT INTO P522 THEN TURN RIGHT ON THE T-JUNCTION STRAIGHT UP TO JOZINI MALL TAXI RANK PICK AND DROP AND RETURN USING THE SAME ROUTE.
12.46	KZPRERC2764445 - JOZINI TO MBOZA
	FROM JOZINI TAXI RANK TURN RIGHT INTO P522 TURN RIGHT INTO JOZINI MALL ROAD PASS MALL, TURN LEFT INTO P1834 STRAIGHT PASS MJINDI FARM GO STRAIGHT UP TO MBOZA PICK AND DROP AND RETURN USING THE SAME ROUTE.
12.47	KZPRERC2764494 - JOZINI TO MSIYANE
	FROM JOZINI TAXI RANK TURN RIGHT INTO P522 STRAIGHT THEN TURN LEFT INTO D850 UP TO MSIYANE PICK AND DROP AND RETURN WITH



LGKZNG12-2019-JUN REGION: ALL

3) Applicant: S GUMEDE ID NO. 6701155745083 Association: MASIBAMBISANE TAXI OWNERS ASSOCIATION 3969 5) Existing Licence Holder: NOT APPLICABLE 6) Existing Licence Holder Address: NOT APPLICABLE 7) Type of application: ADD AUTHORISATIONS/ROUTES 8) Operating Licence Number: LGKZN0603 9) Vehicle Type: MINIBUS 10) 1 X 15 (SEATED) + 0 (STANDING) 11) Region: UMKHANYAKUDE 12.1 KZPRERC2762240 - JOZINI TO MBAZWANA FROM JOZINI TAXI RANK TO MBAZWANA TURN RIGHT INTO P444, TURN RIGHT INTO P444 TO MBAZWANA AND RETURN, PICK AND SAME ROUTE. 12.2 KZPRERC2762289 - JOZINI TO KSALOBE FROM JOZINI TAXI RANK TO MSELENI TURN RIGHT INTO P444 TO MSELENI D1885 PICK AND DROP AND RETURN, PICK AND DROP ROUTE. 12.3 KZPRERC2762338 - JOZINI TO KWAJOBE FROM JOZINI TAXI RANK TO KWAJOBE FROM JOZINI TAXI RANK TO KWAJOBE TURN RIGHT INTO P444 TURN RIGHT INTO D820 TO KWAJOBE PICK AND DROP AND RETURN OFF USING THE SAME ROUTE. 12.4 KZPRERC2762337 - JOZINI TO GUJINI FROM JOZINI TAXI RANK TO GUJINI TURN RIGHT INTO A1138 GUJINI PICK AND DROP AND RETURN USING THE SAME ROUTE. 12.5 KZPRERC2762436 - JOZINI TO MILEKAZI FROM JOZINI TAXI RANK TO GUJINI TURN RIGHT INTO A1138 GUJINI PICK AND DROP AND RETURN USING THE SAME ROUTE. 12.5 KZPRERC2762436 - JOZINI TO VELAKUKHANYA FROM JOZINI TAXI RANK TO MILEKAZI MKUZE P.2-8 TURN LEFT INTO D464 TURN LEFT INTO D464 TURN RIGHT INTO P2-8 TUFT TURN RIGHT INTO A1137 TO VELAKUKHANYA MKUZE N2 TURN LEFT INTO D464 TURN LEFT INTO D464 TURN RIGHT INTO P2-8 TUFT TURN RIGHT INTO A1153 TO VELAKUKHANYA AND RETURN PICK AND DROP ON THE SAME ROUTE. 12.7 KZPRERC276234 - JOZINI TO TSHANENI		
5) Existing Licence Holder: NOT APPLICABLE 7) Type of application: ADD AUTHORISATIONS/ROUTES 8) Operating Licence Number: LGKZN0603 9) Vehicle Type: MINIBUS 10) 1 X 15 (SEATED) + 0 (STANDING) 111) Region: UMKHANYAKUDE 12.1 KZPRERCZ762240 - JOZINI TO MBAZWANA FROM JOZINI TAXI RANK TO MBAZWANA TURN RIGHT INTO P444, TURN RIGHT INTO P444 TO MBAZWANA AND RETURN, PICK AND SAME ROUTE. 12.2 KZPRERC2762289 - JOZINI TO MSELENI FROM JOZINI TAXI RANK TO MSELENI TURN RIGHT INTO P444 TO MSELENI D1885 PICK AND DROP AND RETURN, PICK AND DROP ROUTE. 12.3 KZPRERC2762338 - JOZINI TO KWAJOBE FROM JOZINI TAXI RANK TO KWAJOBE TURN RIGHT INTO P444 TURN RIGHT INTO D820 TO KWAJOBE PICK AND DROP AND RETURN OFF USING THE SAME ROUTE. 12.4 KZPRERC2762337 - JOZINI TO GUJINI FROM JOZINI TAXI RANK TO GUJINI TURN RIGHT INTO A1138 GUJINI PICK AND DROP AND RETURN USING THE SAME ROUTE. 12.5 KZPRERC2762436 - JOZINI TO MHLEKAZI FROM JOZINI TAXI RANK TO MHLEKAZI MKUZE P.2-8 TURN LEFT INTO D1887 TO MHLEKAZI AND RETURN ON THE SAME ROUTE PICK AND JOZINI TAXI RANK TO WELAKUKHANYA FROM JOZINI TAXI RANK TO VELAKUKHANYA FROM JOZINI TAXI RANK TO VELAKUKHANYA MKUZE P.2 TURN LEFT INTO D464 TURN LEFT INTO D464 TURN RIGHT INTO P2-8 TURN RIGHT INTO P10 A1153 TO VELAKUKHANYA AND RETURN PICK AND DROP ON THE SAME ROUTE.		
9) Vehicle Type: MINIBUS 10) 1 X 15 (SEATED) + 0 (STANDING) 11) Region: UMKHANYAKUDE 12.1 KZPRERC2762240 - JOZINI TO MBAZWANA FROM JOZINI TAXI RANK TO MBAZWANA TURN RIGHT INTO P444, TURN RIGHT INTO P444 TO MBAZWANA AND RETURN, PICK AND SAME ROUTE. 12.2 KZPRERC2762289 - JOZINI TO MSELENI FROM JOZINI TAXI RANK TO MSELENI TURN RIGHT INTO P444 TO MSELENI D1885 PICK AND DROP AND RETURN, PICK AND DROP ROUTE. 12.3 KZPRERC2762338 - JOZINI TO KWAJOBE FROM JOZINI TAXI RANK TO KWAJOBE TURN RIGHT INTO P444 TURN RIGHT INTO D820 TO KWAJOBE PICK AND DROP AND RETURN OFF USING THE SAME ROUTE. 12.4 KZPRERC2762387 - JOZINI TO GUJINI FROM JOZINI TAXI RANK TO GUJINI TURN RIGHT INTO A1138 GUJINI PICK AND DROP AND RETURN USING THE SAME ROUTE. 12.5 KZPRERC2762436 - JOZINI TO MHLEKAZI FROM JOZINI TAXI RANK TO MHLEKAZI MKUZE P-2-8 TURN LEFT INTO D1887 TO MHLEKAZI AND RETURN ON THE SAME ROUTE PICK. 12.6 KZPRERC2762485 - JOZINI TO VELAKUKHANYA FROM JOZINI TAXI RANK TO VELAKUKHANYA MKUZE N2 TURN LEFT INTO D464 TURN LEFT INTO D464 TURN RIGHT INTO P2-8 TURN RIGHT INTO A1153 TO VELAKUKHANYA MKUZE N2 TURN LEFT INTO D464 TURN LEFT INTO D464 TURN RIGHT INTO P2-8 TURN RIGHT INTO A1153 TO VELAKUKHANYA AND RETURN PICK AND DROP ON THE SAME ROUTE. 12.7 KZPRERC2762534 - JOZINI TO TSHANENI		
9) Vehicle Type: MINIBUS 10) 1 X 15 (SEATED) + 0 (STANDING) 11) Region: UMKHANYAKUDE 12.1 KZPRERC2762240 - JOZINI TO MBAZWANA FROM JOZINI TAXI RANK TO MBAZWANA TURN RIGHT INTO P444, TURN RIGHT INTO P444 TO MBAZWANA AND RETURN, PICK AND SAME ROUTE. 12.2 KZPRERC2762289 - JOZINI TO MSELENI FROM JOZINI TAXI RANK TO MSELENI TURN RIGHT INTO P444 TO MSELENI D1885 PICK AND DROP AND RETURN, PICK AND DROP ROUTE. 12.3 KZPRERC2762338 - JOZINI TO KWAJOBE FROM JOZINI TAXI RANK TO KWAJOBE TURN RIGHT INTO P444 TURN RIGHT INTO D820 TO KWAJOBE PICK AND DROP AND RETUR OFF USING THE SAME ROUTE. 12.4 KZPRERC2762387 - JOZINI TO GUJINI FROM JOZINI TAXI RANK TO GUJINI TURN RIGHT INTO A1138 GUJINI PICK AND DROP AND RETURN USING THE SAME ROUTE. 12.5 KZPRERC2762436 - JOZINI TO MHLEKAZI FROM JOZINI TAXI RANK TO MHLEKAZI MKUZE P-2-8 TURN LEFT INTO D1887 TO MHLEKAZI AND RETURN ON THE SAME ROUTE PICK OFF USING THE SAME ROUTE.	3000050	
12.1 KZPRERC2762240 - JOZINI TO MBAZWANA FROM JOZINI TAXI RANK TO MBAZWANA TURN RIGHT INTO P444, TURN RIGHT INTO P444 TO MBAZWANA AND RETURN, PICK AND SAME ROUTE. 12.2 KZPRERC2762289 - JOZINI TO MSELENI FROM JOZINI TAXI RANK TO MSELENI TURN RIGHT INTO P444 TO MSELENI D1885 PICK AND DROP AND RETURN, PICK AND DROP ROUTE. 12.3 KZPRERC2762338 - JOZINI TO KWAJOBE FROM JOZINI TAXI RANK TO KWAJOBE TURN RIGHT INTO P444 TURN RIGHT INTO D820 TO KWAJOBE PICK AND DROP AND RETUR OFF USING THE SAME ROUTE. 12.4 KZPRERC2762387 - JOZINI TO GUJINI FROM JOZINI TAXI RANK TO GUJINI TURN RIGHT INTO A1138 GUJINI PICK AND DROP AND RETURN USING THE SAME ROUTE. 12.5 KZPRERC2762436 - JOZINI TO MHLEKAZI FROM JOZINI TAXI RANK TO MHLEKAZI MKUZE P-2-8 TURN LEFT INTO D1887 TO MHLEKAZI AND RETURN ON THE SAME ROUTE PI 12.6 KZPRERC2762485 - JOZINI TO VELAKUKHANYA FROM JOZINI TAXI RANK TO VELAKUKHANYA MKUZE N2 TURN LEFT INTO D464 TURN LEFT INTO D464 TURN RIGHT INTO P2-8 TUFT TURN RIGHT INTO A1133 TO VELAKUKHANYA AND RETURN PICK AND DROP ON THE SAME ROUTE. 12.7 KZPRERC2762534 - JOZINI TO TSHANENI		
FROM JOZINI TAXI RANK TO MBAZWANA TURN RIGHT INTO P444, TURN RIGHT INTO P444 TO MBAZWANA AND RETURN, PICK AND SAME ROUTE. 12.2 KZPRERC2762289 - JOZINI TO MSELENI FROM JOZINI TAXI RANK TO MSELENI TURN RIGHT INTO P444 TO MSELENI D1885 PICK AND DROP AND RETURN, PICK AND DROP ROUTE. 12.3 KZPRERC2762338 - JOZINI TO KWAJOBE FROM JOZINI TAXI RANK TO KWAJOBE TURN RIGHT INTO P444 TURN RIGHT INTO D820 TO KWAJOBE PICK AND DROP AND RETUR OFF USING THE SAME ROUTE. 12.4 KZPRERC2762387 - JOZINI TO GUJINI FROM JOZINI TAXI RANK TO GUJINI TURN RIGHT INTO A1138 GUJINI PICK AND DROP AND RETURN USING THE SAME ROUTE. 12.5 KZPRERC2762436 - JOZINI TO MHLEKAZI FROM JOZINI TAXI RANK TO MHLEKAZI MKUZE P-2-8 TURN LEFT INTO D1887 TO MHLEKAZI AND RETURN ON THE SAME ROUTE PICH KZPRERC2762485 - JOZINI TO VELAKUKHANYA FROM JOZINI TAXI RANK TO VELAKUKHANYA MKUZE N2 TURN LEFT INTO D464 TURN LEFT INTO D464 TURN RIGHT INTO P2-8 TURN RIGHT INTO A1153 TO VELAKUKHANYA AND RETURN PICK AND DROP ON THE SAME ROUTE. 12.7 KZPRERC2762534 - JOZINI TO TSHANENI		
SAME ROUTE. 12.2 KZPRERC2762289 - JOZINI TO MSELENI FROM JOZINI TAXI RANK TO MSELENI TURN RIGHT INTO P444 TO MSELENI D1885 PICK AND DROP AND RETURN, PICK AND DROP ROUTE. 12.3 KZPRERC2762338 - JOZINI TO KWAJOBE FROM JOZINI TAXI RANK TO KWAJOBE TURN RIGHT INTO P444 TURN RIGHT INTO D820 TO KWAJOBE PICK AND DROP AND RETUP OFF USING THE SAME ROUTE. 12.4 KZPRERC2762387 - JOZINI TO GUJINI FROM JOZINI TAXI RANK TO GUJINI TURN RIGHT INTO A1138 GUJINI PICK AND DROP AND RETURN USING THE SAME ROUTE. 12.5 KZPRERC2762436 - JOZINI TO MHLEKAZI FROM JOZINI TAXI RANK TO MHLEKAZI MKUZE P-2-8 TURN LEFT INTO D1887 TO MHLEKAZI AND RETURN ON THE SAME ROUTE PICK PRERC2762485 - JOZINI TO VELAKUKHANYA FROM JOZINI TAXI RANK TO VELAKUKHANYA MKUZE N2 TURN LEFT INTO D464 TURN LEFT INTO D464 TURN RIGHT INTO P2-8 TURN RIGHT INTO A1153 TO VELAKUKHANYA AND RETURN PICK AND DROP ON THE SAME ROUTE. 12.7 KZPRERC2762534 - JOZINI TO TSHANENI		
FROM JOZINI TAXI RANK TO MSELENI TURN RIGHT INTO P444 TO MSELENI D1885 PICK AND DROP AND RETURN, PICK AND DROP ROUTE. 12.3 KZPRERC2762338 - JOZINI TO KWAJOBE FROM JOZINI TAXI RANK TO KWAJOBE TURN RIGHT INTO P444 TURN RIGHT INTO D820 TO KWAJOBE PICK AND DROP AND RETURN OFF USING THE SAME ROUTE. 12.4 KZPRERC2762387 - JOZINI TO GUJINI FROM JOZINI TAXI RANK TO GUJINI TURN RIGHT INTO A1138 GUJINI PICK AND DROP AND RETURN USING THE SAME ROUTE. 12.5 KZPRERC2762436 - JOZINI TO MHLEKAZI FROM JOZINI TAXI RANK TO MHLEKAZI MKUZE P-2-8 TURN LEFT INTO D1887 TO MHLEKAZI AND RETURN ON THE SAME ROUTE PI 12.6 KZPRERC2762485 - JOZINI TO VELAKUKHANYA FROM JOZINI TAXI RANK TO VELAKUKHANYA MKUZE N2 TURN LEFT INTO D464 TURN LEFT INTO D464 TURN RIGHT INTO P2-8 TURN RIGHT INTO A1153 TO VELAKUKHANYA AND RETURN PICK AND DROP ON THE SAME ROUTE. 12.7 KZPRERC2762534 - JOZINI TO TSHANENI	DROP USING THE	
12.3 KZPRERC2762338 - JOZINI TO KWAJOBE FROM JOZINI TAXI RANK TO KWAJOBE TURN RIGHT INTO P444 TURN RIGHT INTO D820 TO KWAJOBE PICK AND DROP AND RETUP OFF USING THE SAME ROUTE. 12.4 KZPRERC2762387 - JOZINI TO GUJINI FROM JOZINI TAXI RANK TO GUJINI TURN RIGHT INTO A1138 GUJINI PICK AND DROP AND RETURN USING THE SAME ROUTE. 12.5 KZPRERC2762436 - JOZINI TO MHLEKAZI FROM JOZINI TAXI RANK TO MHLEKAZI MKUZE P-2-8 TURN LEFT INTO D1887 TO MHLEKAZI AND RETURN ON THE SAME ROUTE PI 12.6 KZPRERC2762485 - JOZINI TO VELAKUKHANYA FROM JOZINI TAXI RANK TO VELAKUKHANYA MKUZE N2 TURN LEFT INTO D464 TURN LEFT INTO D464 TURN RIGHT INTO P2-8 TURN RIGHT INTO A1153 TO VELAKUKHANYA AND RETURN PICK AND DROP ON THE SAME ROUTE. 12.7 KZPRERC2762534 - JOZINI TO TSHANENI		
FROM JOZINI TAXI RANK TO KWAJOBE TURN RIGHT INTO P444 TURN RIGHT INTO D820 TO KWAJOBE PICK AND DROP AND RETUR OFF USING THE SAME ROUTE. 12.4 KZPRERC2762387 - JOZINI TO GUJINI FROM JOZINI TAXI RANK TO GUJINI TURN RIGHT INTO A1138 GUJINI PICK AND DROP AND RETURN USING THE SAME ROUTE. 12.5 KZPRERC2762436 - JOZINI TO MHLEKAZI FROM JOZINI TAXI RANK TO MHLEKAZI MKUZE P-2-8 TURN LEFT INTO D1887 TO MHLEKAZI AND RETURN ON THE SAME ROUTE PI 12.6 KZPRERC2762485 - JOZINI TO VELAKUKHANYA FROM JOZINI TAXI RANK TO VELAKUKHANYA MKUZE N2 TURN LEFT INTO D464 TURN LEFT INTO D464 TURN RIGHT INTO P2-8 TUF TURN RIGHT INTO A1153 TO VELAKUKHANYA AND RETURN PICK AND DROP ON THE SAME ROUTE. 12.7 KZPRERC2762534 - JOZINI TO TSHANENI	USING THE SAME	
OFF USING THE SAME ROUTE. 12.4 KZPRERC2762387 - JOZINI TO GUJINI FROM JOZINI TAXI RANK TO GUJINI TURN RIGHT INTO A1138 GUJINI PICK AND DROP AND RETURN USING THE SAME ROUTE. 12.5 KZPRERC2762436 - JOZINI TO MHLEKAZI FROM JOZINI TAXI RANK TO MHLEKAZI MKUZE P-2-8 TURN LEFT INTO D1887 TO MHLEKAZI AND RETURN ON THE SAME ROUTE PI 12.6 KZPRERC2762485 - JOZINI TO VELAKUKHANYA FROM JOZINI TAXI RANK TO VELAKUKHANYA MKUZE N2 TURN LEFT INTO D464 TURN LEFT INTO D464 TURN RIGHT INTO P2-8 TUF TURN RIGHT INTO A1153 TO VELAKUKHANYA AND RETURN PICK AND DROP ON THE SAME ROUTE. 12.7 KZPRERC2762534 - JOZINI TO TSHANENI		
FROM JOZINI TAXI RANK TO GUJINI TURN RIGHT INTO A1138 GUJINI PICK AND DROP AND RETURN USING THE SAME ROUTE. 12.5 KZPRERC2762436 - JOZINI TO MHLEKAZI FROM JOZINI TAXI RANK TO MHLEKAZI MKUZE P-2-8 TURN LEFT INTO D1887 TO MHLEKAZI AND RETURN ON THE SAME ROUTE PI 12.6 KZPRERC2762485 - JOZINI TO VELAKUKHANYA FROM JOZINI TAXI RANK TO VELAKUKHANYA MKUZE N2 TURN LEFT INTO D464 TURN LEFT INTO D464 TURN RIGHT INTO P2-8 TURN RIGHT INTO A1153 TO VELAKUKHANYA AND RETURN PICK AND DROP ON THE SAME ROUTE. 12.7 KZPRERC2762534 - JOZINI TO TSHANENI	RN BACK AND DROP	
12.5 KZPRERC2762436 - JOZINI TO MHLEKAZI FROM JOZINI TAXI RANK TO MHLEKAZI MKUZE P-2-8 TURN LEFT INTO D1887 TO MHLEKAZI AND RETURN ON THE SAME ROUTE PI 12.6 KZPRERC2762485 - JOZINI TO VELAKUKHANYA FROM JOZINI TAXI RANK TO VELAKUKHANYA MKUZE N2 TURN LEFT INTO D464 TURN LEFT INTO D464 TURN RIGHT INTO P2-8 TUF TURN RIGHT INTO A1153 TO VELAKUKHANYA AND RETURN PICK AND DROP ON THE SAME ROUTE. 12.7 KZPRERC2762534 - JOZINI TO TSHANENI		
FROM JOZINI TAXI RANK TO MHLEKAZI MKUZE P-2-8 TURN LEFT INTO D1887 TO MHLEKAZI AND RETURN ON THE SAME ROUTE PI 12.6 KZPRERC2762485 - JOZINI TO VELAKUKHANYA FROM JOZINI TAXI RANK TO VELAKUKHANYA MKUZE N2 TURN LEFT INTO D464 TURN LEFT INTO D464 TURN RIGHT INTO P2-8 TUF TURN RIGHT INTO A1153 TO VELAKUKHANYA AND RETURN PICK AND DROP ON THE SAME ROUTE. 12.7 KZPRERC2762534 - JOZINI TO TSHANENI		
12.6 KZPRERC2762485 - JOZINI TO VELAKUKHANYA FROM JOZINI TAXI RANK TO VELAKUKHANYA MKUZE N2 TURN LEFT INTO D464 TURN LEFT INTO D464 TURN RIGHT INTO P2-8 TURN RIGHT INTO A1153 TO VELAKUKHANYA AND RETURN PICK AND DROP ON THE SAME ROUTE. 12.7 KZPRERC2762534 - JOZINI TO TSHANENI		
FROM JOZINI TAXI RANK TO VELAKUKHANYA MKUZE N2 TURN LEFT INTO D464 TURN LEFT INTO D464 TURN RIGHT INTO P2-8 TURN RIGHT INTO A1153 TO VELAKUKHANYA AND RETURN PICK AND DROP ON THE SAME ROUTE. 12.7 KZPRERC2762534 - JOZINI TO TSHANENI	CK AND DROP.	
TURN RIGHT INTO A1153 TO VELAKUKHANYA AND RETURN PICK AND DROP ON THE SAME ROUTE. 12.7 KZPRERC2762534 - JOZINI TO TSHANENI		
	RN LEFT INTO A1160	
FROM JOZINI TAVI BANK TO TOLIANIENI DO O TUDNI DIGUT INTO DOOC TUDNI EET INTO DAOCC TO MAVELA DIGU AND DECE		
FROM JOZINI TAXI RANK TO TSHANENI P2-8 TURN RIGHT INTO P236 TURN LEFT INTO D1823 TO MAVELA PICK AND DROP AND RESAME ROUTE.	TURN USING THE	
12.8 KZPRERC2762583 - JOZINI TO MAVELA		
FROM JOZINI TAXI RANK TO MAVELA STORE P2-8 TURN RIGHT INTO P236 TURN LEFT INTO K1823 TO MAVELA PICK AND DROP AN DROP ON THE SAME ROUTE.	ID RETURN PICK AND	
12.9 KZPRERC2762632 - JOZINI TO PONGOLA		
FROM JOZINI TAXI RANK TO PONGOLA TURN LEFT FROM TAXI RANK STRAIGHT AND TURN RIGHT INTO N2 TO PONGOLA TOWN PIRETURN USING THE SAME ROUTE.	ICK AND DROP AND	
12.10 KZPRERC2762681 - JOZINI TO KWASIKHEMELELE		
FROM JOZINI TAXI RANK TO KWASIKHEMELELE JOZINI N2 TURN RIGHT P522 TURN RIGHT INTO P449 LEFT D9 TURN D1834 AND G(KWASIKHEMELELE PICK AND DROP AND RETURN USING THE SAME ROUTE.	O STRAIGHT TO	
12.11 KZPRERC2762730 - JOZINI TO EKUHLEHLENI		
FROM JOZINI TAXI RANK TO EKUHLEHLENI JOZINI N2 TURN RIGHT P522 BHAMBANANA TURN LEFT P443 TO D1841 TURN LEFT TO CLINIC PICK AND DROP AND RETURN USING THE SAME ROUTE.	D1911 EKUHLEHLENI	
12.12 KZPRERC2762779 - JOZINI TO MANYISENI		
FROM JOZINI TAXI RANK TO MANYISENI CLINIC JOZINI N2 TURN RIGHT AT BHAMBANANA TURN LEFT INTO P443 TO D1841 TO MAN AND DROP AND RETURN USING THE SAME ROUTE.	NYISENI CLINIC PICK	
12.13 KZPRERC2762828 - JOZINI TO INGWAVUMA		
FROM JOZINI TAXI RANK TO INGWAVUMA JOZINI N2 TURN RIGHT INTO P522 BHAMBANANA TURN LEFT INTO P443 TO INGWAVUMA AND RETURN USING THE SAME ROUTE.	A PICK AND DROP	
JOZINI TO INGWAVUMA (ALTERNATIVE)		
FROM JOZINI TAXI RANK TURN RIGHT INTO P522 TURN RIGHT INTO P522 TURN LEFT INTO D850 TURN LEFT INTO D1837 TO INGW/DROP AND RETURN USING THE SAME ROUTE.	AVUMA PICK AND	
12.14 KZPRERC2762877 - JOZINI TO NDUMO		
FROM JOZINI TAXI RANK TURN RIGHT INTO P522 BHAMBANANA TURN RIGHT INTO P443 TURN LEFT INTO P435 UP TO NDUMO PIC RETURN WITH PASSENGERS ON THE SAME ROUTE.		
12.15 KZPRERC2762926 - JOZINI TO HLUHLUWE	K AND DROP AND	
FROM JOZINI TAXI RANK TURN LEFT SRAIGHT WITH JOZINI ROAD AND ON N2 TURN LEFT STRAIGHT TO HLUHLUWE TAXI RANK AN PASSENGERS USING THE SAME ROUTE.	K AND DROP AND	



LGKZNG12-2019-JUN

12.16	KZPRERC2762975 - JOZINI TO MTUBATUBA
	FROM JOZINI TO MTUBATUBA TAXI RANK USING EAGLE TURN LEFT ON N2 TURN LEFT INTO R102 TO MTUBATUBA AND RETURN WITH PASSENGER USING THE SAME ROUTE.
12.17	KZPRERC2763024 - JOZINI TO EMPANGENI
	FROM JOZINI TAXI RANK TURN LEFT INTO P522 TURN LEFT INTO N2 STRAIGHT PASS HLUHLUWE, MTUBATUBA STRAIGHT THEN TURN RIGHT INTO P475 STRAIGHT AND TURN LEFT INTO MAIN ROAD THEN TURN RIGHT INTO TANNER ROAD UP TO B-RANK TAXI RANK AND RETURN WITH PASSENGERS USING THE SAME ROUTE.
12.18	KZPRERC2763073 - JOZINI TO MKHUZE
	FROM JOZINI TAXI RANK LEFT INTO N2 TAKE LEFT INTO KINGFISH LEFT INTO KLEBE UP TO MKHUZE TAXI RANK AND RETURN WITH PASSENGERS USING THE SAME ROUTE.
12.19	KZPRERC2763122 - JOZINI TO KWANGWANASE FROM JOZINI TAXI RANK TURN RIGHT INTO P522 IN T-JUCTION TURN RIGHT INTO P443 STRAIGHT TO KWANGWANASE TAXI RANK AND RETURN WITH PASSENGERS USING THE SAME ROUTE.
12.20	KZPRERC2763171 - JOZINI TO CALTONVILLE
	FROM JOZINI TAXI RANK TURN LEFT INTO P522, TURN RIGHT INTO N2 STRAIGHT PASS PONGOLA STRAIGHT PASS PIET RITIEF PASS ERMELO JOIN N17 TURN RIGHT INTO N3 STRAIGHT, TURN LEFT INTO R29 STRAIGHT PASS KLERSDORP THEN TURN RIGHT INTO R23 UP TO CARLTONVILLE AND RETURN WITH PASSENGERS USING THE SAME ROUTE.
12.21	KZPRERC2763220 - JOZINI TO JOHANNESBURG
	FROM JOZINI TAXI RANK TURN LEFT INTO P522 TURN RIGHT INTO N2 STRAIGHT INTO PONGOLA, PIET RETIEF TURN RIGHT TO R23, TURN LEFT TO MURRAY STREET R29 TO BETHAL, TRICHARD, KINROSE DEVON SPRINGS, TURN RIGHT R51, PAUL KRUGER HOOFWEG, TURN LEFT TO VOORTREKKER TO BENONI RANK, TURN LEFT TO R21 TO BOKSBURG TURN RIGHT TO R29, OR ERMELO JOIN N17 STRAIGHT THEN TURN RIGHT INTO N3 STRAIGHT, TURN RIGHT INTO M2, TURN LEFT INTO RISSIK AND THEN TURN RIGHT DEVILLIERS TO PARK CITY AND RETURN OR TURN TO JOE SLOVO TURN LEFT TO WOLMARANE TURN LEFT HARRISSON TURN LEFT DEVILLIERS TO PARK CITY AND RETURN WITH PASSENGERS.
	JOZINI TO JOHANNESBURG (ALTERNATIVE)
	FROM JOZINI TAXI RANK TURN LEFT INTO P522 TURN RIGHT INTO N2 STRAIGHT INTO PONGOLA, PIET RETIEF TURN RIGHT TO R23, TURN LEFT R21 THEN TURN RIGHT R11, TURN LEFT TO MURRAY STREET R29 TO BETHAL, TRICHARD, KINROSE ALENDRA AND SPRINGS N17 TURN RIGHT VYFDELAAN R29, TURN RIGHT R51PAUL KRUGER HOOFWEG TURN LEFT TO BENONI R29 TURN LEFT TO VOORTREKKER STRAIGHT TO BENONI TAXI RANK TURN TO PIANTATION STREET M2, TURN LEFT TO RISSIK TURN RIGHT DEVILLIES TO PARK CITY IN JOHANNESBURG OR TURN LEFT JOE SLOVO, TURN LEFT TO WOLMARNE AND TURN LEFT HARRISSION TO DE VILLIES TO PARK CITY IN JOHANNESBURG AND RETURN WITH PASSENGERS USING THE SAME ROUTES.
12.22	KZPRERC2763269 - JOZINI TO ULUNDI
	FROM JOZINI TAXI RANK TURN LEFT INTO P522 TURN LEFT INTO N2 THEN TURN RIGHT INTO R618, TURN RIGHT INTO R66 STRAIGHT AND TURN RIGHT AGAIN IN PRINCESS MAGOGO UP TO ULUNDI TAXI RANK DROP OFF AND RETURN WITH PASSENGERS USING THE SAME ROUTE.
12.23	KZPRERC2763318 - JOZINI TO NONGOMA
	FROM JOZINI TAXI RANK TURN LEFT INTO P522, TURN LEFT ON N2 THEN TURN RIGHT INTO R618, TURN RIGHT INTO R66 UP TO NONGOMA TAXI RANK DROP OFF AND RETURN WITH PASSENGERS USING THE SAME ROUTE.
12.24	KZPRERC2763367 - JOZINI TO HLABISA
	FROM JOZINI TAXI RANK TURN LEFT INTO P522, TURN LEFT INTO N2 THEN TURN RIGHT INTO P450 UP TO HLABISA TAXI RANK DROP OFF AND RETURN WITH PASSENGERS USING THE SAME ROUTE.
12.25	KZPRERC2763416 - JOZINI TO GOLELA
	FROM JOZINI TAXI RANK TURN LEFT INTO P522, TURN RIGHT INTO N2 AND TURN RIGHT INTO NO NAME ROAD GRAVELL ROAD UP TO GOLELA AND RETURN USING THE SAME ROUTE.
12.26	KZPRERC2763465 - JOZINI TO STANGER
	FROM JOZINI TAXI RANK TURN LEFT INTO P522, TURN RIGHT INTO N2 STRAIGHT THEN TURN LEFT INTO NO NAME ROAD AND TURN LEFT INTO STANGER UP TO STANGER TAXI RANK AND RETURN WITH PASSENGERS USING THE SAME ROUTE.
12.27	KZPRERC2763514 - JOZINI TO MABIBI
	FROM JOZINI TAXI RANK TURN RIGHT INTO P532, TURN RIGHT INTO P449 AND TURN LEFT INTO D9, TURN RIGHT INTO 1850 UP TO MABIBI AND
12.28	RETURN USING THE SAME ROUTE. KZPRERC2763563 - JOZINI TO EBUHLENI
12.20	FROM JOZINI TAXI RANK TURN LEFT INTO P522 TURN LEFT INTO N2 THEN TURN LEFT INTO R618, TURN LEFT INTO D180, TURN RIGHT INTO D240, TURN RIGHT D1812 PICK AND DROP UP TO EBUHLENI AND RETURN USING THE SAME ROUTE.
12.29	KZPRERC2763612 - JOZINI TO MASHAVANE
	FROM JOZINI TAXI RANK TURN RIGHT INTO P522 GO STRAIGHT UP TO T-JUNCTION THEN TURN LEFT INTO P443, TURN RIGHT INTO P1842 UP TO MASHAVANA PICK AND DROP AND RETURN WITH PASSENGERS USING THE SAME ROUTE.
12.30	KZPRERC2763661 - JOZINI TO MANGQUNGUBEZANA
	FROM JOZINI TAXI RANK TURN LEFT INTO P522, TURN LEFT INTO N2 THEN TURN LEFT INTO KING FISH, TURN RIGHT INTO P2/8 AND THEN TURN LEFT INTO D1887 UP TO MANGQUNGUBEZANA PICK AND DROP AND RETURN USING THE SAME ROUTE WITH PASSENGERS.
12.31	KZPRERC2763710 - JOZINI TO BIVA KLEBE
	FROM JOZINI TAXI RANK TURN RIGHT INTO P522, TURN RIGHT INTO P449 THEN TURN LEFT INTO D9, TURN RIGHT INTO D21 AND GO STRAIGHT UP TO BIZA PICK AND DROP AND RETURN USING THE SAME ROUTE.
12.32	KZPRERC2763759 - JOZINI TO MANABA
	FROM JOZINI TAXI RANK TURN RIGHT INTO P522 TURN RIGHT INTO P449 THEN TURN LEFT INTO D9, TURN RIGHT INTO D1850 TURN RIGHT INTO D1882 UP TO MANABA PICK AND DROP AND RETURN USING THE SAME ROUTE AND RETURN WITH PASSENGERS.



LGKZNG12-2019-JUN REGION: ALL

12.33	KZPRERC2763808 - JOZINI TO MKHONJENI
	FROM JOZINI TAXI RANK TURN RIGHT INTO P522, TURN RIGHT INTO P449 THEN TURN LEFT INTO D9 STRAIGHT UP TO MKHONJANENI PICK AND DROP
	AND RETURN BACK WITH PASSENGERS.
12.34	KZPRERC2763857 - JOZINI TO GERMISTON
	FROM JOZINI TAXI RANK TURN LEFT INTO P522 TURN RIGHT INTO N2 PASS PONGOLA, PIET RETIEF, ERMELO JOIN N17 TURN RIGHT INTO R29 PASS BETHAL TRICHARD, KINROSS, LEANDRA JOIN R51 PAUL KRUGER HOUFWEG, TURN LEFT INTO R21 VOORTREKKER PASS BENONI TURN LEFT INTO R21 UP TO GERMISTONE TAXI RANK AND RETURN USING THE SAME ROUTE WITH PASSENGERS.
12.35	KZPRERC2763906 - JOZINI TO NQUTSHINI
	FROM JOZINI TAXI RANK TURN LEFT INTO P522, TURN RIGHT INTO N2 TURN LEFT INTO ZULUNYANA THEN LEFT INTO R22, TURN RIGHT INTO D675 UP TO NQUTSHINI PICK AND DROP AND RETURN USING THE SAME ROUTE.
12.36	KZPRERC2763955 - JOZINI TO VRYHEID
	FROM JOZINI TAXI RANK TURN LEFT INTO P522, TURN RIGHT INTO N2, TURN LEFT INTO R69, TURN LEFT INTO R66 THEN TURN RIGHT AT TOTAL GARAGE UP TO VRYHEID TAXI RANK DROP OFF AND RETURN BACK WITH PASSENGERS USING THE SAME ROUTE.
12.37	KZPRERC2764004 - JOZINI TO DURBAN
	FROM JOZINI TAXI RANK TURN LEFT INTO P522, TURN LEFT INTO N2 PASS MKHUZE, HLUHLUWE, MTUBATUBA, RICHARDS BAY TURN RIGHT TO EMPANGENI, MTHUNZINI, GINGINDLOVU, STANGER, UMHLALI, SHAKASKRAAL, TONGAAT, VERULAM, MOUNT EDGECOMBE, AVOCA TO DURBAN AND RETURN WITH PASSENGERS USING THE SAME ROUTE.
12.38	KZPRERC2764053 - JOZINI TO KLERKDORP
	FROM JOZINI TAXI RANK TURN LEFT INTO P522, TURN RIGHT INTO N2 STRAIGHT TO PONGOLA, PIET RETIEF, ERMELO TURN RIGHT TO R23, TURN LEFT TO R21, TURN RIGHT TO R11, TURN LEFT TO MURRAY STREET, R29 TO BETHAL TURN LEFT TO R29 TRIOCHARD, KINROSE ALEXANDRA TURN LEFT TO R50, TURN RIGHT TO N17, TURN LEFT N3 TURN LEFT TO N12, TURN LEFT TO UNDERSON DROP OFF AND RETURN WITH PASSENGERS USING THE SAME ROUTE.
12.39	KZPRERC2764102 - JOZINI TO WELKOM
	FROM JOZINI TAXI RANK TURN LEFT INTO P522 TURN RIGHT INTO N2 STRAIGHT INTO PONGOLA, PIET RETIEF TURN RIGHT TO R23, TURN LEFT R21 THEN TURN RIGHT R11, TURN LEFT TO MURRAY STREET R29 TO BETHAL, TRICHARD, KINROSS, ALENDRA, DEVON, SPRING N17 TURN LEFT TO N3 THEN TURN LEFT TO N12 CALTONVILLE, POTCHEFSTROOM TO WELKOM TAXI RANK DROP OFF AND RETURN WITH PASSENGERS USING THE SAME ROUTE.
12.40	KZPRERC2764151 - JOZINI TO NDONSA
	FROM JOZINI TAXI RANK TURN RIGHT INTO P522 TURN RIGHT TO P449 PICK AND DROP AND RETURN USING THE SAME ROUTE PICK AND DROP.
12.41	KZPRERC2764200 - JOZINI TO MABUYAKHULU
	FROM JOZINI TAXI RANK TURN RIGHT INTO P522 TURN LEFT TO P443 TO MABUYAKHULU PICK AND DROP AND RETURN ON THE SAME ROUTE.
12.42	KZPRERC2764249 - JOZINI TO EKUKHANYENI
	FROM JOZINI TAXI RANK TURN RIGHT INTO P522, TURN LEFT INTO P443 STRAIGHT UP TO BHAMBANANA TURN RIGHT TO D1842 PICK AND DROP AND RETURN ON THE SAME ROUTE.
12.43	KZPRERC2764298 - JOZINI TO EMANYISENI
	FROM JOZINI TAXI RANK TURN RIGHT INTO P522 TURN LEFT INTO P443 TO D1841 MANYISENI CLINIC AND RETURN WITH THE SAME ROUTE PICK AND DROP.
12.44	KZPRERC2764347 - JOZINI TO BHAMBANANI
	FROM JOZINI TAXI RANK TURN RIGHT INTO P522 STRAIGHT TURN LEFT INTO P443 BHAMBANANI THEN RIGHT INTO D2375 UP TO BHAMBANANI PICK AND DROP AND RETURN WITH PASSENGERS USING THE SAME ROUTE.
12.45	KZPRERC2764396 - JOZINI TO JOZINI MALL
	FROM JOZINI TAXI RANK TURN RIGHT INTO P522 THEN TURN RIGHT ON THE T-JUNCTION STRAIGHT UP TO JOZINI MALL TAXI RANK PICK AND DROP AND RETURN USING THE SAME ROUTE.
12.46	KZPRERC2764445 - JOZINI TO MBOZA
	FROM JOZINI TAXI RANK TURN RIGHT INTO P522 TURN RIGHT INTO JOZINI MALL ROAD PASS MALL, TURN LEFT INTO P1834 STRAIGHT PASS MJINDI FARM GO STRAIGHT UP TO MBOZA PICK AND DROP AND RETURN USING THE SAME ROUTE.
12.47	KZPRERC2764494 - JOZINI TO MSIYANE
	FROM JOZINI TAXI RANK TURN RIGHT INTO P522 STRAIGHT THEN TURN LEFT INTO D850 UP TO MSIYANE PICK AND DROP AND RETURN WITH PASSENGERS USING THE SAME ROUTE.



LGKZNG12-2019-JUN

1)	Application Number: APP0050333	2)	Gazette Number: LGKZNG12-2019-JUN
3)	Applicant: TV FAKUDE ID NO. 7604065433080 Association: MASIBAMBISANE TAXI OWNERS ASSOCIATION	4)	Applicant Address: P.O BOX 54 MKUZE KWAZULU-NATAL
5)	Existing Licence Holder: NOT APPLICABLE ID NO. NOT APPLICABLE	6)	3965 Existing Licence Holder Address: NOT APPLICABLE
7)	Type of application: ADD AUTHORISATIONS/ROUTES	8)	Operating Licence Number: LGKZN0603000032
9) 11)	Vehicle Type: MINIBUS Region: UMKHANYAKUDE	10)	1 X 15 (SEATED) + 0 (STANDING)
12.1	KZPRERC2762240 - JOZINI TO MBAZWANA		
	FROM JOZINI TAXI RANK TO MBAZWANA TURN RIGHT INTO P444, TURN RI SAME ROUTE.	GHT INTO) P444 TO MBAZWANA AND RETURN, PICK AND DROP USING THE
12.2	KZPRERC2762289 - JOZINI TO MSELENI		
	FROM JOZINI TAXI RANK TO MSELENI TURN RIGHT INTO P444 TO MSELEN ROUTE.	I D1885 P	ICK AND DROP AND RETURN, PICK AND DROP USING THE SAME
12.3	KZPRERC2762338 - JOZINI TO KWAJOBE		
	FROM JOZINI TAXI RANK TO KWAJOBE TURN RIGHT INTO P444 TURN RIGHOFF USING THE SAME ROUTE.	IT INTO D	820 TO KWAJOBE PICK AND DROP AND RETURN BACK AND DROP
12.4	KZPRERC2762436 - JOZINI TO MHLEKAZI		
	FROM JOZINI TAXI RANK TO MHLEKAZI MKUZE P-2-8 TURN LEFT INTO D188	87 TO MH	LEKAZI AND RETURN ON THE SAME ROUTE PICK AND DROP.
12.5	KZPRERC2762485 - JOZINI TO VELAKUKHANYA		
	FROM JOZINI TAXI RANK TO VELAKUKHANYA MKUZE N2 TURN LEFT INTO TURN RIGHT INTO A1153 TO VELAKUKHANYA AND RETURN PICK AND DRO	D464 TUP OP ON TH	RN LEFT INTO D464 TURN RIGHT INTO P2-8 TURN LEFT INTO A1160 E SAME ROUTE.
12.6	KZPRERC2762534 - JOZINI TO TSHANENI		
	FROM JOZINI TAXI RANK TO TSHANENI P2-8 TURN RIGHT INTO P236 TURN SAME ROUTE.	LEFT IN	TO D1823 TO MAVELA PICK AND DROP AND RETURN USING THE
12.7	KZPRERC2762583 - JOZINI TO MAVELA		
	FROM JOZINI TAXI RANK TO MAVELA STORE P2-8 TURN RIGHT INTO P236 DROP ON THE SAME ROUTE.	TURN LE	FT INTO K1823 TO MAVELA PICK AND DROP AND RETURN PICK AND
12.8	KZPRERC2762632 - JOZINI TO PONGOLA		
	FROM JOZINI TAXI RANK TO PONGOLA TURN LEFT FROM TAXI RANK STRARETURN USING THE SAME ROUTE.	AIGHT AN	D TURN RIGHT INTO N2 TO PONGOLA TOWN PICK AND DROP AND
12.9	KZPRERC2762681 - JOZINI TO KWASIKHEMELELE		
	FROM JOZINI TAXI RANK TO KWASIKHEMELELE JOZINI N2 TURN RIGHT P5 KWASIKHEMELELE PICK AND DROP AND RETURN USING THE SAME ROUT		RIGHT INTO P449 LEFT D9 TURN D1834 AND GO STRAIGHT TO
12.10	KZPRERC2762730 - JOZINI TO EKUHLEHLENI		
	FROM JOZINI TAXI RANK TO EKUHLEHLENI JOZINI N2 TURN RIGHT P522 BI CLINIC PICK AND DROP AND RETURN USING THE SAME ROUTE.	HAMBANA	ANA TURN LEFT P443 TO D1841 TURN LEFT TO D1911 EKUHLEHLENI
12.11	KZPRERC2762779 - JOZINI TO MANYISENI		
	FROM JOZINI TAXI RANK TO MANYISENI CLINIC JOZINI N2 TURN RIGHT AT AND DROP AND RETURN USING THE SAME ROUTE.	BHAMBA	NANA TURN LEFT INTO P443 TO D1841 TO MANYISENI CLINIC PICK
12.12	KZPRERC2762828 - JOZINI TO INGWAVUMA		
	FROM JOZINI TAXI RANK TO INGWAVUMA JOZINI N2 TURN RIGHT INTO P52 AND RETURN USING THE SAME ROUTE.	22 BHAME	BANANA TURN LEFT INTO P443 TO INGWAVUMA PICK AND DROP
	JOZINI TO INGWAVUMA (ALTERNATIVE)		
	FROM JOZINI TAXI RANK TURN RIGHT INTO P522 TURN RIGHT INTO P522 T DROP AND RETURN USING THE SAME ROUTE.	URN LEF	T INTO D850 TURN LEFT INTO D1837 TO INGWAVUMA PICK AND
12.13	KZPRERC2762877 - JOZINI TO NDUMO		
	FROM JOZINI TAXI RANK TURN RIGHT INTO P522 BHAMBANANA TURN RIG RETURN WITH PASSENGERS ON THE SAME ROUTE.	HT INTO	P443 TURN LEFT INTO P435 UP TO NDUMO PICK AND DROP AND
12.14	KZPRERC2762926 - JOZINI TO HLUHLUWE		
	FROM JOZINI TAXI RANK TURN LEFT SRAIGHT WITH JOZINI ROAD AND ON PASSENGERS USING THE SAME ROUTE.	N2 TURN	I LEFT STRAIGHT TO HLUHLUWE TAXI RANK AND RETURN WITH
12.15	KZPRERC2762975 - JOZINI TO MTUBATUBA		
	FROM JOZINI TO MTUBATUBA TAXI RANK USING EAGLE TURN LEFT ON N2 USING THE SAME ROUTE.	TURN LE	EFT INTO R102 TO MTUBATUBA AND RETURN WITH PASSENGER



LGKZNG12-2019-JUN

_ ا_	(ZPRERC2763024 - JOZINI TO EMPANGENI		
P	ROM JOZINI TAXI RANK TURN LEFT INTO P522 TURN LEFT INTO N2 STRAIGHT PASS HLUHLUWE, MTUBATUBA STRAIGHT THEN TURN RIGHT INTO 1475 STRAIGHT AND TURN LEFT INTO MAIN ROAD THEN TURN RIGHT INTO TANNER ROAD UP TO B-RANK TAXI RANK AND RETURN WITH 14SSENGERS USING THE SAME ROUTE.		
12.17 K	ZPRERC2763073 - JOZINI TO MKHUZE		
	ROM JOZINI TAXI RANK LEFT INTO N2 TAKE LEFT INTO KINGFISH LEFT INTO KLEBE UP TO MKHUZE TAXI RANK AND RETURN WITH PASSENGERS ISING THE SAME ROUTE.		
12.18 K	ZPRERC2763122 - JOZINI TO KWANGWANASE		
	ROM JOZINI TAXI RANK TURN RIGHT INTO P522 IN T-JUCTION TURN RIGHT INTO P443 STRAIGHT TO KWANGWANASE TAXI RANK AND RETURN WITH PASSENGERS USING THE SAME ROUTE.		
12.19 K	ZPRERC2763171 - JOZINI TO CALTONVILLE		
N	ROM JOZINI TAXI RANK TURN LEFT INTO P522, TURN RIGHT INTO N2 STRAIGHT PASS PONGOLA STRAIGHT PASS PIET RITIEF PASS ERMELO JOIN I17 TURN RIGHT INTO N3 STRAIGHT, TURN LEFT INTO R29 STRAIGHT PASS KLERSDORP THEN TURN RIGHT INTO R23 UP TO CARLTONVILLE AND RETURN WITH PASSENGERS USING THE SAME ROUTE.		
12.20 K	ZPRERC2763220 - JOZINI TO JOHANNESBURG		
FROM JOZINI TAXI RANK TURN LEFT INTO P522 TURN RIGHT INTO N2 STRAIGHT INTO PONGOLA, PIET RETIEF TURN RIGHT TO R23, TURI MURRAY STREET R29 TO BETHAL, TRICHARD, KINROSE DEVON SPRINGS, TURN RIGHT R51, PAUL KRUGER HOOFWEG, TURN LEFT TO VOORTREKKER TO BENONI RANK, TURN LEFT TO R21 TO BOKSBURG TURN RIGHT TO R29, OR ERMELO JOIN N17 STRAIGHT THEN TURN N3 STRAIGHT, TURN RIGHT INTO M2, TURN LEFT INTO RISSIK AND THEN TURN RIGHT DEVILLIERS TO PARK CITY AND RETURN OR TURN SLOVO TURN LEFT TO WOLMARANE TURN LEFT HARRISSON TURN LEFT DEVILLIERS TO PARK CITY AND RETURN WITH PASSENGERS.			
Jo	OZINI TO JOHANNESBURG (ALTERNATIVE)		
V R S	FROM JOZINI TAXI RANK TURN LEFT INTO P522 TURN RIGHT INTO N2 STRAIGHT INTO PONGOLA, PIET RETIEF TURN RIGHT TO R23, TURN LEFT R21 (HEN TURN RIGHT R11, TURN LEFT TO MURRAY STREET R29 TO BETHAL, TRICHARD, KINROSE ALENDRA AND SPRINGS N17 TURN RIGHT (YFDELAAN R29, TURN RIGHT R51PAUL KRUGER HOOFWEG TURN LEFT TO BENONI R29 TURN LEFT TO VOORTREKKER STRAIGHT TO BENONI TAXI BANK TURN TO PIANTATION STREET M2, TURN LEFT TO RISSIK TURN RIGHT DEVILLIES TO PARK CITY IN JOHANNESBURG OR TURN LEFT JOE BLOVO, TURN LEFT TO WOLMARNE AND TURN LEFT HARRISSION TO DE VILLIES TO PARK CITY IN JOHANNESBURG AND RETURN WITH PASSENGERS ISING THE SAME ROUTES.		
12.21 K	ZPRERC2763269 - JOZINI TO ULUNDI		
	ROM JOZINI TAXI RANK TURN LEFT INTO P522 TURN LEFT INTO N2 THEN TURN RIGHT INTO R618, TURN RIGHT INTO R66 STRAIGHT AND TURN RIGHT GAIN IN PRINCESS MAGOGO UP TO ULUNDI TAXI RANK DROP OFF AND RETURN WITH PASSENGERS USING THE SAME ROUTE.		
12.22 K	ZPRERC2763318 - JOZINI TO NONGOMA		
	ROM JOZINI TAXI RANK TURN LEFT INTO P522, TURN LEFT ON N2 THEN TURN RIGHT INTO R618, TURN RIGHT INTO R66 UP TO NONGOMA TAXI RANK PROP OFF AND RETURN WITH PASSENGERS USING THE SAME ROUTE.		
12.23 K	ZPRERC2763367 - JOZINI TO HLABISA		
	ROM JOZINI TAXI RANK TURN LEFT INTO P522, TURN LEFT INTO N2 THEN TURN RIGHT INTO P450 UP TO HLABISA TAXI RANK DROP OFF AND RETURN WITH PASSENGERS USING THE SAME ROUTE.		
12.24 K	ZPRERC2763416 - JOZINI TO GOLELA		
	ROM JOZINI TAXI RANK TURN LEFT INTO P522, TURN RIGHT INTO N2 AND TURN RIGHT INTO NO NAME ROAD GRAVELL ROAD UP TO GOLELA AND RETURN USING THE SAME ROUTE.		
12.25 K	ZPRERC2763465 - JOZINI TO STANGER		
	ROM JOZINI TAXI RANK TURN LEFT INTO P522, TURN RIGHT INTO N2 STRAIGHT THEN TURN LEFT INTO NO NAME ROAD AND TURN LEFT INTO STANGER UP TO STANGER TAXI RANK AND RETURN WITH PASSENGERS USING THE SAME ROUTE.		
12.26 K	ZPRERC2763514 - JOZINI TO MABIBI		
	ROM JOZINI TAXI RANK TURN RIGHT INTO P532, TURN RIGHT INTO P449 AND TURN LEFT INTO D9, TURN RIGHT INTO 1850 UP TO MABIBI AND RETURN USING THE SAME ROUTE.		
12.27 K	ZPRERC2763563 - JOZINI TO EBUHLENI		
	ROM JOZINI TAXI RANK TURN LEFT INTO P522 TURN LEFT INTO N2 THEN TURN LEFT INTO R618, TURN LEFT INTO D180, TURN RIGHT INTO D240, URN RIGHT D1812 PICK AND DROP UP TO EBUHLENI AND RETURN USING THE SAME ROUTE.		
	ZPRERC2763612 - JOZINI TO MASHAVANE		
F	ROM JOZINI TAXI RANK TURN RIGHT INTO P522 GO STRAIGHT UP TO T-JUNCTION THEN TURN LEFT INTO P443, TURN RIGHT INTO P1842 UP TO MASHAVANA PICK AND DROP AND RETURN WITH PASSENGERS USING THE SAME ROUTE.		
	ZPRERC2763661 - JOZINI TO MANGQUNGUBEZANA		
	ROM JOZINI TAXI RANK TURN LEFT INTO P522, TURN LEFT INTO N2 THEN TURN LEFT INTO KING FISH, TURN RIGHT INTO P2/8 AND THEN TURN LEFT NTO D1887 UP TO MANGQUNGUBEZANA PICK AND DROP AND RETURN USING THE SAME ROUTE WITH PASSENGERS.		
	ZPRERC2763710 - JOZINI TO BIVA KLEBE		
	ROM JOZINI TAXI RANK TURN RIGHT INTO P522, TURN RIGHT INTO P449 THEN TURN LEFT INTO D9, TURN RIGHT INTO D21 AND GO STRAIGHT UP TO BIZA PICK AND DROP AND RETURN USING THE SAME ROUTE.		
	IZPRERC2763759 - JOZINI TO MANABA		
	ROM JOZINI TAXI RANK TURN RIGHT INTO P522 TURN RIGHT INTO P449 THEN TURN LEFT INTO D9, TURN RIGHT INTO D1850 TURN RIGHT INTO D1882 JP TO MANABA PICK AND DROP AND RETURN USING THE SAME ROUTE AND RETURN WITH PASSENGERS.		
	IZPRERC2763808 - JOZINI TO MKHONJENI		



LGKZNG12-2019-JUN REGION: ALL

12.33	KZPRERC2763857 - JOZINI TO GERMISTON
	FROM JOZINI TAXI RANK TURN LEFT INTO P522 TURN RIGHT INTO N2 PASS PONGOLA, PIET RETIEF, ERMELO JOIN N17 TURN RIGHT INTO R29 PASS BETHAL TRICHARD, KINROSS, LEANDRA JOIN R51 PAUL KRUGER HOUFWEG, TURN LEFT INTO R21 VOORTREKKER PASS BENONI TURN LEFT INTO R21 UP TO GERMISTONE TAXI RANK AND RETURN USING THE SAME ROUTE WITH PASSENGERS.
12.34	KZPRERC2763906 - JOZINI TO NQUTSHINI
	FROM JOZINI TAXI RANK TURN LEFT INTO P522, TURN RIGHT INTO N2 TURN LEFT INTO ZULUNYANA THEN LEFT INTO R22, TURN RIGHT INTO D675 UP TO NQUTSHINI PICK AND DROP AND RETURN USING THE SAME ROUTE.
12.35	KZPRERC2763955 - JOZINI TO VRYHEID
	FROM JOZINI TAXI RANK TURN LEFT INTO P522, TURN RIGHT INTO N2, TURN LEFT INTO R69, TURN LEFT INTO R66 THEN TURN RIGHT AT TOTAL GARAGE UP TO VRYHEID TAXI RANK DROP OFF AND RETURN BACK WITH PASSENGERS USING THE SAME ROUTE.
12.36	KZPRERC2764004 - JOZINI TO DURBAN
	FROM JOZINI TAXI RANK TURN LEFT INTO P522, TURN LEFT INTO N2 PASS MKHUZE, HLUHLUWE, MTUBATUBA, RICHARDS BAY TURN RIGHT TO EMPANGENI, MTHUNZINI, GINGINDLOVU, STANGER, UMHLALI, SHAKASKRAAL, TONGAAT, VERULAM, MOUNT EDGECOMBE, AVOCA TO DURBAN AND RETURN WITH PASSENGERS USING THE SAME ROUTE.
12.37	KZPRERC2764053 - JOZINI TO KLERKDORP
	FROM JOZINI TAXI RANK TURN LEFT INTO P522, TURN RIGHT INTO N2 STRAIGHT TO PONGOLA, PIET RETIEF, ERMELO TURN RIGHT TO R23, TURN LEFT TO R21, TURN RIGHT TO R11, TURN LEFT TO MURRAY STREET, R29 TO BETHAL TURN LEFT TO R29 TRIOCHARD, KINROSE ALEXANDRA TURN LEFT TO R50, TURN RIGHT TO N17, TURN LEFT N3 TURN LEFT TO N12, TURN LEFT TO UNDERSON DROP OFF AND RETURN WITH PASSENGERS USING THE SAME ROUTE.
12.38	KZPRERC2764102 - JOZINI TO WELKOM
	FROM JOZINI TAXI RANK TURN LEFT INTO P522 TURN RIGHT INTO N2 STRAIGHT INTO PONGOLA, PIET RETIEF TURN RIGHT TO R23, TURN LEFT R21 THEN TURN RIGHT R11, TURN LEFT TO MURRAY STREET R29 TO BETHAL, TRICHARD, KINROSS, ALENDRA, DEVON, SPRING N17 TURN LEFT TO N3 THEN TURN LEFT TO N12 CALTONVILLE, POTCHEFSTROOM TO WELKOM TAXI RANK DROP OFF AND RETURN WITH PASSENGERS USING THE SAME ROUTE.
12.39	KZPRERC2764151 - JOZINI TO NDONSA
	FROM JOZINI TAXI RANK TURN RIGHT INTO P522 TURN RIGHT TO P449 PICK AND DROP AND RETURN USING THE SAME ROUTE PICK AND DROP.
12.40	KZPRERC2764200 - JOZINI TO MABUYAKHULU
	FROM JOZINI TAXI RANK TURN RIGHT INTO P522 TURN LEFT TO P443 TO MABUYAKHULU PICK AND DROP AND RETURN ON THE SAME ROUTE.
12.41	KZPRERC2764249 - JOZINI TO EKUKHANYENI
	FROM JOZINI TAXI RANK TURN RIGHT INTO P522, TURN LEFT INTO P443 STRAIGHT UP TO BHAMBANANA TURN RIGHT TO D1842 PICK AND DROP AND RETURN ON THE SAME ROUTE.
12.42	KZPRERC2764298 - JOZINI TO EMANYISENI
	FROM JOZINI TAXI RANK TURN RIGHT INTO P522 TURN LEFT INTO P443 TO D1841 MANYISENI CLINIC AND RETURN WITH THE SAME ROUTE PICK AND DROP.
12.43	KZPRERC2764347 - JOZINI TO BHAMBANANI
	FROM JOZINI TAXI RANK TURN RIGHT INTO P522 STRAIGHT TURN LEFT INTO P443 BHAMBANANI THEN RIGHT INTO D2375 UP TO BHAMBANANI PICK AND DROP AND RETURN WITH PASSENGERS USING THE SAME ROUTE.
12.44	KZPRERC2764396 - JOZINI TO JOZINI MALL
	FROM JOZINI TAXI RANK TURN RIGHT INTO P522 THEN TURN RIGHT ON THE T-JUNCTION STRAIGHT UP TO JOZINI MALL TAXI RANK PICK AND DROP AND RETURN USING THE SAME ROUTE.
12.45	KZPRERC2764445 - JOZINI TO MBOZA
	FROM JOZINI TAXI RANK TURN RIGHT INTO P522 TURN RIGHT INTO JOZINI MALL ROAD PASS MALL, TURN LEFT INTO P1834 STRAIGHT PASS MJINDI FARM GO STRAIGHT UP TO MBOZA PICK AND DROP AND RETURN USING THE SAME ROUTE.
12.46	KZPRERC2764494 - JOZINI TO MSIYANE
	FROM JOZINI TAXI RANK TURN RIGHT INTO P522 STRAIGHT THEN TURN LEFT INTO D850 UP TO MSIYANE PICK AND DROP AND RETURN WITH PASSENGERS USING THE SAME ROUTE.
12.47	KZPRERC2762387 - JOZINI TO GUJINI
	FROM JOZINI TAXI RANK TO GUJINI TURN RIGHT INTO A1138 GUJINI PICK AND DROP AND RETURN USING THE SAME ROUTE.



LGKZNG12-2019-JUN

1)	Application Number: APP0050334	2)	Gazette Number: LGKZNG12-2019-JUN			
3)	Applicant: J GUMEDE	4)	Applicant Address:			
'	ID NO. 5909055328089	٠,	PO BOX 823			
	Association: MASIBAMBISANE TAXI OWNERS ASSOCIATION		JOZINI KWAZULU-NATAL			
	Existing Licence Holder: NOT APPLICABLE	C)	3969 Existing Licence Holder Address:			
5)	ID NO. NOT APPLICABLE	6)	NOT APPLICABLE			
7)	Type of application: ADD AUTHORISATIONS/ROUTES	8)	Operating Licence Number: LGKZN0603000686			
9)	Vehicle Type: MINIBUS	10)	1 X 15 (SEATED) + 0 (STANDING)			
11)	Region: UMKHANYAKUDE	•				
12.1	KZPRERC2762240 - JOZINI TO MBAZWANA					
	FROM JOZINI TAXI RANK TO MBAZWANA TURN RIGHT INTO P444, TURN RIGSAME ROUTE.	GHT INTO	D P444 TO MBAZWANA AND RETURN, PICK AND DROP USING THE			
12.2	KZPRERC2762289 - JOZINI TO MSELENI					
	FROM JOZINI TAXI RANK TO MSELENI TURN RIGHT INTO P444 TO MSELENI ROUTE.	I D1885 P	ICK AND DROP AND RETURN, PICK AND DROP USING THE SAME			
12.3	KZPRERC2762338 - JOZINI TO KWAJOBE					
	FROM JOZINI TAXI RANK TO KWAJOBE TURN RIGHT INTO P444 TURN RIGH	IT INTO D	820 TO KWAJOBE PICK AND DROP AND RETURN BACK AND DROP			
12.4	OFF USING THE SAME ROUTE. KZPRERC2762387 - JOZINI TO GUJINI					
	FROM JOZINI TAXI RANK TO GUJINI TURN RIGHT INTO A1138 GUJINI PICK A	VVID DDO	D AND DETUDALLICING THE CAME DOLLTE			
12.5	KZPRERC2762436 - JOZINI TO MHLEKAZI	AND DAG	F AND RETURN USING THE SAME ROUTE.			
	FROM JOZINI TAXI RANK TO MHLEKAZI MKUZE P-2-8 TURN LEFT INTO D188	R7 TO MH	II EKAZI AND RETURN ON THE SAME BOUTE PICK AND DROP			
12.6	KZPRERC2762485 - JOZINI TO VELAKUKHANYA	37 TO WILL	ELECTRICATION OF THE GAME HOUSE HOLD BIRD.			
	FROM JOZINI TAXI RANK TO VELAKUKHANYA MKUZE N2 TURN LEFT INTO I	D464 TUF	RN LEFT INTO D464 TURN RIGHT INTO P2-8 TURN LEFT INTO A1160			
	TURN RIGHT INTO A1153 TO VELAKUKHANYA AND RETURN PICK AND DRO					
12.7	KZPRERC2762534 - JOZINI TO TSHANENI	FROM JOZINI TAXI RANK TO TSHANENI P2-8 TURN RIGHT INTO P236 TURN LEFT INTO D1823 TO MAVELA PICK AND DROP AND RETURN USING THE				
	SAME ROUTE.	LEFT IN	TO D1823 TO MAVELA PICK AND DROP AND RETURN USING THE			
12.8	KZPRERC2762583 - JOZINI TO MAVELA					
	FROM JOZINI TAXI RANK TO MAVELA STORE P2-8 TURN RIGHT INTO P236 DROP ON THE SAME ROUTE.	TURN LE	FT INTO K1823 TO MAVELA PICK AND DROP AND RETURN PICK AND			
12.9	KZPRERC2762632 - JOZINI TO PONGOLA					
	FROM JOZINI TAXI RANK TO PONGOLA TURN LEFT FROM TAXI RANK STRA RETURN USING THE SAME ROUTE.	IGHT AN	D TURN RIGHT INTO N2 TO PONGOLA TOWN PICK AND DROP AND			
12.10	KZPRERC2762681 - JOZINI TO KWASIKHEMELELE					
	FROM JOZINI TAXI RANK TO KWASIKHEMELELE JOZINI N2 TURN RIGHT P5: KWASIKHEMELELE PICK AND DROP AND RETURN USING THE SAME ROUT		RIGHT INTO P449 LEFT D9 TURN D1834 AND GO STRAIGHT TO			
12.11	KZPRERC2762730 - JOZINI TO EKUHLEHLENI					
	FROM JOZINI TAXI RANK TO EKUHLEHLENI JOZINI N2 TURN RIGHT P522 BICLINIC PICK AND DROP AND RETURN USING THE SAME ROUTE.	HAMBANA	ANA TURN LEFT P443 TO D1841 TURN LEFT TO D1911 EKUHLEHLENI			
12.12	KZPRERC2762779 - JOZINI TO MANYISENI					
	FROM JOZINI TAXI RANK TO MANYISENI CLINIC JOZINI N2 TURN RIGHT AT AND DROP AND RETURN USING THE SAME ROUTE.	BHAMBA	NANA TURN LEFT INTO P443 TO D1841 TO MANYISENI CLINIC PICK			
12.13	KZPRERC2762828 - JOZINI TO INGWAVUMA					
	FROM JOZINI TAXI RANK TO INGWAVUMA JOZINI N2 TURN RIGHT INTO P52 AND RETURN USING THE SAME ROUTE.	2 BHAME	BANANA TURN LEFT INTO P443 TO INGWAVUMA PICK AND DROP			
	JOZINI TO INGWAVUMA (ALTERNATIVE)					
	FROM JOZINI TAXI RANK TURN RIGHT INTO P522 TURN RIGHT INTO P522 T DROP AND RETURN USING THE SAME ROUTE.	URN LEF	T INTO D850 TURN LEFT INTO D1837 TO INGWAVUMA PICK AND			
12.14	KZPRERC2762877 - JOZINI TO NDUMO					
	FROM JOZINI TAXI RANK TURN RIGHT INTO P522 BHAMBANANA TURN RIGI RETURN WITH PASSENGERS ON THE SAME ROUTE.	HT INTO	P443 TURN LEFT INTO P435 UP TO NDUMO PICK AND DROP AND			
12.15	KZPRERC2762926 - JOZINI TO HLUHLUWE					
	FROM JOZINI TAXI RANK TURN LEFT SRAIGHT WITH JOZINI ROAD AND ON PASSENGERS USING THE SAME ROUTE.	N2 TURN	I LEFT STRAIGHT TO HLUHLUWE TAXI RANK AND RETURN WITH			



LGKZNG12-2019-JUN REGION: ALL

PERM ACOM TO MIDBATUBA TAN RAMK USING EAGLE TURN LEFT INTO N2 TURN LEFT INTO RIDGE TO MIDBATUBA AND RETURN WITH PASSENCER USING THE SAME SOUTH: PROM ACOM TAN TAWAR TURN. LEFT INTO PS2 TURN LEFT INTO N2 STRAIGHT PASS HUALUWE, MIDBATUBA STRAIGHT THEN TURN RIGHT INTO PASSENGERS USING THE SAME ROUTE. 12.19 APPRENCESSOR 3- JOZEN TO MICHIUSE PROM ACOM TAND TAND RAME LEFT INTO N2 TAKE LEFT INTO N2 STRAIGHT PASS HUALUWE, MIDBATUBA STRAIGHT THEN TURN RIGHT INTO PASSENGERS USING THE SAME ROUTE. 12.10 APPRENCESSOR 3- JOZEN TO MICHIUSE PROM ACOM TAND TAND LEFT INTO N2 TAKE LEFT INTO KNOGFISH LEFT INTO KLEEP UP TO MICHIUSE TAXI RAMK AND RETURN WITH PASSENGERS USING THE SAME ROUTE. 12.11 APPRENCESSOR TAN DAME LEFT INTO N2 TAKE LEFT INTO KNOGFISH LEFT INTO KLEEP UP TO MICHIUSE TAXI RAMK AND RETURN WITH PASSENGERS PASSENGERS USING THE SAME ROUTE. 12.20 APPRENCESSOR TAN DAME TURN DIRET WITO TO SEZ IN T-JUCTION TURN RIGHT INTO PASS STRAIGHT TO KNOARQWANASE TAXI RAMK AND RETURN WITH PASSENGERS PASSENGERS USING THE SAME ROUTE. 12.21 APPRENCESSOR TAXI DAME TURN LEFT INTO PEZE TURN RIGHT INTO N2 STRAIGHT PASS PENGELS STRAIGHT PASS PENGES TO KNOARQWANASE TAXI RAMK AND RETURN WITH PASSENGERS USING THE SAME ROUTE. PROM ACOM TAXI DAME TURN LEFT INTO PEZE TURN RIGHT INTO N2 STRAIGHT PASS PENGES THAN THE PASS PENGES OF THE NUMB RIGHT THAT OR RIGHT INTO N2 STRAIGHT PASS PENGES TO PASS PENGES OF THE NUMB RIGHT TO ROUTE PASS PENGES OF THE NUMB RIGHT INTO N2 STRAIGHT TO PONDOLA, PET RETIRE TURN RIGHT TO POX ACTIVA NO RETURN WITH PASSENCED TO PASS OF THE PASS PENGES USING THE SAME ROUTE. 12.21 APPERICATED AND AND AND THAT LEFT INTO PASS TURN RIGHT INTO N2 STRAIGHT AND PONDOLA, PET RETIRE TURN RIGHT IN NEXT THAT THE PASS PENGES OF T	12.16	KZPRERC2762975 - JOZINI TO MTUBATUBA
USING THE SAME ROUTE 17. APPERGAGNAS - ADDITION TO REMANDERIU 17. APPERGAGNAS - ADDITION TO REMANDERIU 17. APPERGAGNAS - ADDITION TO REMANDERIU 17. APPERGAGNAS - ADDITION TO SEMANDERIU 17. APPERGAGNAS - ADDITION TO SEMANDERIU 17. APPERGAGNAS - ADDITION SAME ROUTE 17. APPERCAGNAS - AD	12.10	
FERM JODINI TADI BANK TURNI EET INTO PASZ TURNI EET INTO NE STRAGSHT PASS HUJRU WE MTURATURA STRAGSHT THEN TURN RIGHT INTO PASSENCERS URING THE SAME ROUTE. 12.18 INSPRENCESSORS JODIN TO MARHUZE FROM JOZINI TADI BANK LEFT INTO NE TAKE LEFT INTO KINGRISH LEFT INTO KINGRISH LEFT INTO KINGRISH LEFT INTO MEDIE PROMISED UND THE SAME ROUTE. 12.19 INSPRENCESSORS JODIN TO KWANGWANASE FROM JOZINI TADI BANK LEFT INTO NE TAKE LEFT INTO KINGRISH LEFT INTO KINGRISH LEFT INTO KINGRISH THE SAME ROUTE. 12.19 INSPRENCESSORS JODIN TO KWANGWANASE FROM JOZINI TADI BANK TURN RIGHT INTO PASZ IN T-JUCTION TURN RIGHT INTO PAS STRAGGHT TO KWANGWANASE TAXI RANK AND RETURN WITH PASSENGERS BENEFICED TO THE SAME ROUTE. 12.20 INSPRENCESSORS THE SAME ROUTE. 12.21 INSPRENCESSORS THE SAME ROUTE. 12.22 INSPRENCESSORS THE SAME ROUTE. 12.24 INSPRENCESSORS THE SAME ROUTE. 12.26 INSPRENCESSORS THE SAME ROUTE. 12.27 INSPRENCESSORS THE SAME ROUTE. 12.28 INSPRENCESSORS THE SAME ROUTE. 12.29 INSPRENCESSORS THE SAME ROUTE. 12.20 INSPRENCESSORS THE SAME ROUTE. 12.20 INSPRENCESSORS THE SAME ROUTE. 12.21 INSPRENCESSORS THE SAME ROUTE. 12.21 INSPRENCESSORS THE SAME ROUTE. 12.22 INSPRENCESSORS JODIN TO LOCATIONNALE. 12.24 INSPRENCESSORS JODIN TO LOCATIONNALE. 12.25 INSPRENCESSORS JODIN TO LOCATIONNALE. 12.26 INSPRENCESSORS JODIN TO LOCATIONNALE. 12.27 INSPRENCESSORS JODIN TO LOCATIONNALE. 12.28 INSPRENCESSORS JODIN TO LOCATIONNALE. 12.29 INSPRENCESSORS JODIN TO LOCATIONNALE. 12.20 INSPRENCESSORS JODIN TO LOCATIONNALE. 12.21 INSPRENCESSORS JODIN TO LOCATIONNALE. 12.22 INSPRENCESSORS JODIN TO LOCATIONNALE. 12.23 INSPRENCESSORS JODIN TO LOCATIONNALE. 12.24 INSPRENCESSORS JODIN TO LOCATIONNALE. 12.25 INSPRENCESSORS JODIN TO LOCATIONNALE. 12.26 INSPRENCESSORS JODIN TO LOCATIONNALE. 12.27 INSPRENCESSORS JODIN TO LOCATIONNALE. 12.28 INSPRENCESSORS JODIN TO LOCATIONNALE. 12.29 INSPRENCESSORS JODIN TO LOCATIONNALE. 12.20 INSPRENCESSORS JODIN TO LOCATIONNALE. 12.21 INSPRENCESSORS JODIN TO LOCATIONNALE. 12.26 INSPRENCESSORS JODIN TO LO		USING THE SAME ROUTE.
PASS STRAIGHT AND TURN LEFT INTO MAIN FOAD THEN TURN RIGHT INTO TANNER ROAD UP TO 8-RANK TAXI RANK AND RETURN WITH PASSENGERS UNING THE SAME ROUTE. 12.19 KOPPERCEZESSOFS, JOZNIN TO KIMANGWAMASE FROM JOZNIN TAX RANK LEFT INTO NE TAKE LEFT INTO KINGRISH LEFT INTO KLEBE UP TO MKHUZE TAXI RANK AND RETURN WITH PASSENGERS USING THE SAME ROUTE. 12.10 KOPPERCEZESSES JOZNIN TO KIMANGWAMASE FROM JOZNIN TAX RANK LEFT INTO RESERVE WITH THE SAME ROUTE. 12.20 KOPPERCEZESSES JOZNIN TO KIMANGWAMASE FROM JOZNIN TAXI SAME ROUTE. 12.21 KOPPERCEZESSES JOZNIN TO KIMANGWAMASE FROM JOZNIN TAXI SAME ROUTE. 12.22 KOPPERCEZESSES JOZNIN TO CALTONILLE FROM JOZNIN TAXI SAME ROUTE. 12.23 KOPPERCEZESSES JOZNIN TO CALTONILLE FIND ROSE THIN RIGHT INTO BESTRAIGHT PASS POMOCIAL STRAIGHT PASS PLET RITTER PASS ENGRED OF THE TURN RIGHT INTO RESIDENCE OF THE RITTER SHAPE INTO RESIDENCE OF THE TURN RIGHT INTO RESIDENCE OF THE RITTER SHAPE INTO RITTER SHAPE INTO RESIDENCE OF THE RITTER SHAPE INTO RITTER SHAPE INTO RESIDENCE OF THE RITTER SHAPE INTO RITTER SHAPE INTO RESIDENCE OF THE RITTER SHAPE INTO RITTER SHAPE INTO RITTER SHAPE INTO RESIDENCE OF THE RITTER SHAPE INTO RITT	12.17	KZPRERC2763024 - JOZINI TO EMPANGENI
FROM JOZINI TAXI, RANK TURN LEFT INTO N2 TAKE LEFT INTO KINGRISH LEFT INTO KLEBE UP TO MKHUZE TAXI RANK AND RETURN WITH PASSENGERS 12.19 KZPRERCZ785122 - JOZINI TO KWANGWANASE 12.20 KZPRERCZ785122 - JOZINI TO GAL TOWILLE 12.20 KZPRERCZ785123 - JOZINI TO GAL TOWILLE 12.21 KZPRERCZ785123 - JOZINI TO GAL TOWILLE 12.20 KZPRERCZ785137 - JOZINI TO GAL TOWILLE 12.21 KZPRERCZ785129 - JOZINI TO GAL TOWILLE 12.21 KZPRERCZ785120 - JOZINI TO JOHANNESBURG 12.21 KZPRERCZ785220 - JOZINI TO JOHANNESBURG 12.22 KZPRERCZ785220 - JOZINI TO JOHANNESBURG 12.23 KZPRERCZ785220 - JOZINI TO JOHANNESBURG 12.24 KZPRERCZ785220 - JOZINI TO JOHANNESBURG 12.25 KZPRERCZ785220 - JOZINI TO JOHANNESBURG 12.26 KZPRERCZ785220 - JOZINI TO JOHANNESBURG 12.27 KZPRERCZ785220 - JOZINI TO JOHANNESBURG 12.28 KZPRERCZ785220 - JOZINI TO JOHANNESBURG 12.29 KZPRERCZ785220 - JOZINI TO JOHANNESBURG 12.20 KZPRERCZ785220 - JOZINI TO JOHANNESBURG 12.20 KZPRERCZ785220 - JOZINI TO JOHANNESBURG ALTERNATIVE) 12.21 KZPRERCZ785220 - JOZINI TO JOHANNESBURG ALTERNATIVE) 12.22 KZPRERCZ785220 - JOZINI TO JOHANNESBURG ALTERNATIVE) 12.23 KZPRERCZ785220 - JOZINI TO JOHANNESBURG ALTERNATIVE) 12.24 KZPRERCZ785220 - JOZINI TO JOHANNESBURG AND RETURN RIGHT INTO N2 STRAIGHT INTO PORSOLA, PIET RETIEF TURN RIGHT TO RESET TO RISK TURN RIGHT INTO PORSOLA, PIET RETIEF TURN RIGHT TO RESET TURN RIGHT INTO N2 THEN TURN RIGHT INTO PORSOLA, PIET RETIEF TURN RIGHT TO RESET TURN RIGHT TO RESET TURN RIGHT TO PORSOLA, PIET RETIEF TURN RIGHT TO N2 THEN TURN RIGHT INTO PORSOLA, PIET RETIEF TURN RIGHT TOWN D1 TURN RIGHT TO WARRANG TURN RIGHT TO WARRANG TURN RIGHT T		P475 STRAIGHT AND TURN LEFT INTO MAIN ROAD THEN TURN RIGHT INTO TANNER ROAD UP TO B-RANK TAXI RANK AND RETURN WITH
USING THE SAME ROUTE 12.0 KZPRERGZ9312 - JOZDNI TO KWANGWANASE FROM JOZINI TAX, RANK TURN RIGHT INTO PS22 IN TJUCTION TURN RIGHT INTO P443 STRAIGHT TO KWANGWANASE TAXI RANK AND RETURN WIT PASSENGERS USING THE SAME ROUTE FROM JOZINI TAXI RANK TURN LEFT INTO PS22. TURN RIGHT INTO N2 STRAIGHT PASS PONGOLA STRAIGHT PASS PIET RITTER PASS ERMELO JOIN INT TURN RIGHT INTO RITTOR INTO THE STRAIGHT PASS RITTER RIGHT INTO RITTOR RITTOR RIGHT INTO RITTOR RIGHT INTO RITTOR RIGHT INTO RITTOR RITTOR RITTOR RIGHT INTO RITTOR RITTOR RIGHT INTO RITTOR RITTOR RITTOR RITTOR RITTOR RIGHT INTO RITTOR	12.18	KZPRERC2763073 - JOZINI TO MKHUZE
PROM. JOZINI TAXI RANK TURN RIGHT INTO P522 IN T-JUCTION TURN RIGHT INTO P443 STRAIGHT TO KWANGWANASE TAXI RANK AND RETURN WITE ASSERMENTS USING THE SAME ROUTE. PROM. JOZINI TAXI RANK TURN LEFT INTO P522 TURN RIGHT INTO N2 STRAIGHT PASS PONGOLA STRAIGHT PASS PIET RITTER PASS ERMELO JOIN INTO TURN RIGHT INTO RAY INTO P472 TURN RIGHT INTO R29 STRAIGHT PASS KLERSOORP THEN TURN RIGHT INTO R29 UP TO CARL TOWNILLE AND RETURN WITH PASSENGERS USING THE SAME ROUTE. PROM. JOZINI TAXI RANK TURN LEFT INTO P522 TURN RIGHT INTO R29 STRAIGHT PASS KLERSOORP THEN TURN RIGHT INTO R29 UP TO CARL TOWNILLE AND RETURN WITH PASSENGERS USING THE SAME ROUTE. PROM. JOZINI TAXI RANK TURN LEFT INTO P522 TURN RIGHT INTO R29 STRAIGHT PASS KLERSOORP THEN TURN RIGHT TO R29. TURN RIGHT TO R29 TURN RIGHT TO P420		USING THE SAME ROUTE.
PASSENGERS USING THE SAME ROUTE 20 (XPEREGY28171 - JOZDIN TO CALTONNILE 21 (XPEREGY28171 - JOZDIN TO CALTONNILE 22 (XPEREGY28171 - JOZDIN TO CALTONNILE 23 (XPEREGY28220 - JOZDIN TO JOZDIN TAN IRAN TURN LEFT INTO PS2. TURN IRGHT INTO N2 STRAIGHT PASS POMOGUA STRAIGHT PASS PIET RITEF PASS SERVEL JOZDIN TO LONG STRAIGHT PASS STRAIGHT PASS POMOGUA STRAIGHT PASS PIET RITEF PASS SERVEL JOZDIN TO JOZDIN TAN IRAN TURN LEFT INTO PS2. TURN IRGHT INTO PASS KLERSDORP THEN TURN RIGHT INTO PASSENGERS USING THE SAME ROUTE 12.21 (XPEREGY28220 - JOZDIN TO JOJANANSSENGE SURIORS) SERVENS. TO MIN RIGHT STRAIGHT INTO PASSENGERS THEN LEFT TO RESPONDENCE AND REPORTS. THEN INTO SERVENS THEN INTO PASSENGERS THEN LEFT TO RESPONDENCE AND REPORTS. THEN INTO SERVENS THEN INTO PASSENGERS THEN LEFT TO RESPONDENCE AND REPORTS. THEN INTO SERVENS THEN INTO PASSENGERS THEN LEFT TO WOODSTREAMS TO BENOND HAME TO READ SERVENS. THEN INTO PASSENGERS THEN INTO MEAN THEN INTO PASSENGERS. JOZINI TO JOHANNESSURG ALTERNATIVE FROM JOZINI TAN RANK TURN LEFT INTO PEZE TURN RIGHT INTO NE STRAIGHT INTO PONGOLA, PIET RETIEF TURN RIGHT TO RESPONDENCE. FROM JOZINI TAN RANK TURN LEFT INTO PEZE TURN RIGHT INTO NE STRAIGHT INTO PONGOLA, PIET RETIEF TURN RIGHT TO RESPONDENCE. FROM JOZINI TAN INTO PASSENGERS USED THE LEFT TO SERVEN THE SERVENCE OF TURN LEFT TO WOODSTRAIN TO RESPONDENCE AND RESPONDENCE AND THE SERVENCE AND THE SER	12.19	KZPRERC2763122 - JOZINI TO KWANGWANASE
FROM JOZINI TAXI RANK TURN LEFT INTO P222. TURN RIGHT INTO N2 STRAIGHT PASS POMOGUA STRAIGHT PASS PIET RITIEF PASS ERMELO JOIN NT TURN RIGHT INTO N2 STRAIGHT TURN LEFT INTO R22 STRAIGHT PASS KLERSDOMP THEN TURN RIGHT INTO R23 UP TO CARLTONVILLE AND RELIGIOUS CONTROL OF THE PASS REPORT OF THE PASS OF THE PASS REPORT OF THE PASS REPORT OF THE PASS OF THE PASS REPORT OF THE PASS REPORT OF THE PASS OF THE PASS REPORT OF THE PASS REPORT OF THE PASS OF THE PASS OF THE PASS REPORT OF THE PASS REPORT OF THE PASS OF THE PASS REPORT OF THE PASS OF THE PASS REPORT OF THE PASS REPORT OF THE PASS OF THE PASS OF THE PASS REPORT OF THE PASS REPORT OF THE PASS OF THE PASS OF THE PASS REPORT OF THE PASS OF THE PASS OF THE PASS REPORT OF T		FROM JOZINI TAXI RANK TURN RIGHT INTO P522 IN T-JUCTION TURN RIGHT INTO P443 STRAIGHT TO KWANGWANASE TAXI RANK AND RETURN WITH PASSENGERS USING THE SAME ROUTE.
IN 17 TURN RIGHT INTO NS STRAIGHT, TURN LEFT INTO R29 STRAIGHT PASS KLERSDORP THEN TURN RIGHT INTO R23 UP TO CARLTONVILLE AND RETURN WITH PASSENGES UNION TO LOVANNESSURG AND RETURN RIGHT INTO R25 TURN RIGHT R35 TURN R35 T	12.20	KZPRERC2763171 - JOZINI TO CALTONVILLE
FROM JOZINI TAXI BANK TURN LEFT INTO PR22 TURN RIGHT INTO N2 STRAIGHT INTO PONDOLA PIET BETEF TURN RIGHT TO RES. THEN LEFT TO WHITE PROPERTY AND STRAIGHT ST		
MURRAY STREET R3S TO BETHAL, TRICHARD, KINROSE DEVON SPRINGS, TURN RIGHT TO PASO, OR EMBLO, JOIN NY STRAIGHT THEN TURN RIGHT TO YOORTREKKER TO BERONN RANK, TURN LEFT TOR 71 DE BORSBURG TURN RIGHT TO PARK CITY AND RETURN RIGHT TO ASSISTANCH, TURN RIGHT INTO MISSIK AND THEN TURN RIGHT DEVILLERS TO PARK CITY AND RETURN WITH PASSENGERS. JOZIN TO JOHANNESBURG (ALTERNATIVE) FROM JOZIN TAY, JOHN THEN THEN LEFT THAN SISSIK AND THEN TURN RIGHT INTO PONGOLA, PIET RETURN WITH PASSENGERS. JOZIN TO JOHANNESBURG (ALTERNATIVE) FROM JOZIN TAY, JOHN THEN THEN LEFT TO MURRAY STREET ROS TO BETHAL. THICKARD, KINGOER ALENGRA, AND SPRINGS IN TURN RIGHT FOR PASOLAR PROMOZINA THEN THEN LEFT TO CONDITION THEN THEN LEFT TO CHARLES THEN THE PASOLAR PROMOZINA THEN THEN LEFT TO CHARLES THE PASOLAR PROMOZINA THEN THEN LEFT TO CHARLES THE PASOLAR PROMOZINA THEN LEFT TO CHARLES THE PASOLAR PROMOZINA THEN LEFT TO CHARLES THEN THEN LEFT TO CHARLES THE PASOLAR PROMOZINA THEN RIGHT TO BEND THE PASOLAR PROMOZINA THEN LEFT TO CHARLES THE PASOLAR PROMOZINA THEN LEFT THEN RIGHT TO REPORT THE PASOLAR PROMOZINA THEN LEFT THEN PASOLAR PROMOZINA THEN LEFT THEN LEFT TO CHARLES THEN RIGHT THAT PASSENGERS USING THE SAME ROUTE. 12.22 KZPRERCZESSIB - JOZIN TO MULLIONI TAXI RANK DROP OFF AND RETURN WITH PASSENGERS USING THE SAME ROUTE. 12.23 KZPRERCZESSIB - JOZIN TO NONGOMA FROM JOZINI TAXI RANK TURN LEFT INTO PS22, TURN LEFT INTO N2 THEN TURN RIGHT INTO R618, TURN RIGHT INTO R66 UP TO NONGOMA TAXI RANG DROP OFF AND RETURN WITH PASSENGERS USING THE SAME ROUTE. 12.24 KZPRERCZESSIB - JOZIN TO NONGOMA THE SAME ROUTE. 12.25 KZPRERCZESSIB - JOZIN TO NONGOMA THE SAME ROUTE. 12.26 KZPRERCZESSIB - JOZIN TO NONGOMA THE SAME ROUTE. 12.27 KZPRERCZESSIB - JOZIN TO NONGOMA THE SAME ROUTE. 12.28 KZPRERCZESSIB - JOZIN TO NONGOMA THE SAME ROUTE. 12.29 KZPRERCZESSIB - JOZIN TO NONGOMA THE SAME R	12.21	KZPRERC2763220 - JOZINI TO JOHANNESBURG
FROM JOZINI TAXI RANK TURN LEFT INTO PS22 TURN RIGHT INTO N2 STRAIGHT INTO PONGOLA, PIET RETIEF TURN RIGHT TO R2S, TURN LEFT RETIEF TURN RIGHT SHAW, REPLAY STREET R2S TO BETHAL, TRICHARD, KINRIOSE ALEDRA AND STRAIGHT RIGHT INTO MURRAY STREET R2S TO BETHAL, TRICHARD, KINRIOSE ALEDRA AND TURN RIGHT SHAW, RIGHT INTO PROVIDED THE RETIEF TURN RIGHT SHAW, RIGHT RIGHT INTO RESIDENCE AND STRAIGHT RIGHT OF SHAW, RIGHT RIGHT TO BENOM ITA. SLOVO, TURN LEFT TO WOLMARD AND TURN LEFT HARRISSION TO DE VILLES TO PARK CITY IN JOHANNESBURG ON TURN LEFT AND SLOVO, TURN LEFT AND TURN RIGHT INTO		VOORTREKKER TO BENONI RANK, TURN LEFT TO R21 TO BOKSBURG TURN RIGHT TO R29, OR ERMELO JOIN N17 STRAIGHT THEN TURN RIGHT INTO N3 STRAIGHT, TURN RIGHT INTO M2, TURN LEFT INTO RISSIK AND THEN TURN RIGHT DEVILLIERS TO PARK CITY AND RETURN OR TURN TO JOE
THEN TURN RIGHT B11, TURN LEFT TO MURARY STREET R29 TO BETHAL, TRICHARD, KINROSE ALROPA AND SPRINGS N17 TURN RIGHT VYPELAN R29, TURN RIGHT B119-AU KRUGER HOOPWEG TURN LEFT TO BENON R29 TURN LEFT LO VOORTREKKER STRAIGHT TO BENON! TA RANK TURN TO PIANTATION STREET M2, TURN LEFT TO RISSIK TURN RIGHT DEVILLES TO PARK CITY IN JOHANNESBURG ON TURN LEFT AS REAL TO YOU CAN AND TURN LEFT AND TURN LEFT HOOPWEG TURN. LEFT WIT IN SIGHT INTO PARK CITY IN JOHANNESBURG AND RETURN WITH PASSENGE USING THE SAME ROUTES. ***ERROCE/PERC		JOZINI TO JOHANNESBURG (ALTERNATIVE)
FROM JOZINI TAXI RANK TURN LEFT INTO P522 TURN LEFT INTO N2 THEN TURN RIGHT INTO R618, TURN RIGHT INTO R66 STRAIGHT AND TURN RIGAD IN PRINCESS MAGGOG UP TO ULUNDI TAXI RANK DROP OFF AND RETURN WITH PASSENGERS USING THE SAME ROUTE. 12.23 KZPRERC2763318 - JOZINI TO NONGOMA FROM JOZINI TAXI RANK TURN LEFT INTO P522, TURN LEFT ON N2 THEN TURN RIGHT INTO R618, TURN RIGHT INTO R66 UP TO NONGOMA TAXI RANG DROP OFF AND RETURN WITH PASSENGERS USING THE SAME ROUTE. 12.24 KZPRERC2763367 - JOZINI TO HLABISA FROM JOZINI TAXI RANK TURN LEFT INTO P522, TURN LEFT INTO N2 THEN TURN RIGHT INTO P450 UP TO HLABISA TAXI RANK DROP OFF AND RETURN WITH PASSENGERS USING THE SAME ROUTE. 12.25 KZPRERC2763316 - JOZINI TO GOLELA FROM JOZINI TAXI RANK TURN LEFT INTO P522, TURN RIGHT INTO N2 AND TURN RIGHT INTO N0 NAME ROAD GRAVELL ROAD UP TO GOLELA AND RETURN USING THE SAME ROUTE. 12.26 KZPRERC2763416 - JOZINI TO STANGER FROM JOZINI TAXI RANK TURN LEFT INTO P522, TURN RIGHT INTO N2 STRAIGHT THEN TURN LEFT INTO N0 NAME ROAD AND TURN LEFT INTO STANGER UP TO STANGER TAXI RANK AND RETURN WITH PASSENGERS USING THE SAME ROUTE. 12.27 KZPRERC276345 - JOZINI TO MABIBI FROM JOZINI TAXI RANK TURN RIGHT INTO P522, TURN RIGHT INTO P449 AND TURN LEFT INTO D9, TURN RIGHT INTO 1850 UP TO MABIBI AND RETURN USING THE SAME ROUTE. 12.28 KZPRERC2763563 - JOZINI TO EBUHLENI FROM JOZINI TAXI RANK TURN LEFT INTO P522 TURN LEFT INTO N2 THEN TURN LEFT INTO R618, TURN LEFT INTO D180, TURN RIGHT INTO D440, TURN RIGHT INTO MASHAVANE FROM JOZINI TAXI RANK TURN LEFT INTO P522 TURN LEFT INTO N2 THEN TURN LEFT INTO R443, TURN RIGHT INTO P449, TURN RIGHT INTO P443, TURN RIGHT INTO P449, TURN RIGHT INTO P443, TURN RIGHT INTO P443, TURN RIGHT INTO P449 AND TURN LEFT INTO R443, TURN RIGHT INTO P443 AND TURN LEFT INTO D440, TURN RIGHT INTO P440, TURN RIGHT INTO D440, TURN RIGHT INTO D440, TURN RIGHT INTO D440, TURN RIGHT INTO D440, TUR		VYFDELAAN R29, TURN RIGHT R51PAUL KRUGER HOOFWEG TURN LEFT TO BENONI R29 TURN LEFT TO VOORTREKKER STRAIGHT TO BENONI TAXI RANK TURN TO PIANTATION STREET M2, TURN LEFT TO RISSIK TURN RIGHT DEVILLIES TO PARK CITY IN JOHANNESBURG OR TURN LEFT JOE SLOVO, TURN LEFT TO WOLMARNE AND TURN LEFT HARRISSION TO DE VILLIES TO PARK CITY IN JOHANNESBURG AND RETURN WITH PASSENGERS
AGAIN IN PRINCESS MAGOGO UP TO ULUNDI TAXI RANK DROP OFF AND RETURN WITH PASSENGERS USING THE SAME ROUTE. 12.23 KZPRERC2763318 - JOZINI TO NONGOMA FROM JOZINI TAXI RANK TURN LEFT INTO PS22, TURN LEFT ON N2 THEN TURN RIGHT INTO R618, TURN RIGHT INTO R66 UP TO NONGOMA TAXI RADROP OFF AND RETURN WITH PASSENGERS USING THE SAME ROUTE. 12.24 KZPRERC2763367 - JOZINI TO HLABISA FROM JOZINI TAXI RANK TURN LEFT INTO PS22, TURN LEFT INTO N2 THEN TURN RIGHT INTO P450 UP TO HLABISA TAXI RANK DROP OFF AND RETURN WITH PASSENGERS USING THE SAME ROUTE. 12.25 KZPRERC2763416 - JOZINI TO GOLELA FROM JOZINI TAXI RANK TURN LEFT INTO PS22, TURN RIGHT INTO N2 AND TURN RIGHT INTO NO NAME ROAD GRAVELL ROAD UP TO GOLELA AND RETURN USING THE SAME ROUTE. 12.26 KZPRERC2763465 - JOZINI TO STANGER FROM JOZINI TAXI RANK TURN LEFT INTO PS22, TURN RIGHT INTO N2 STRAIGHT THEN TURN LEFT INTO NO NAME ROAD AND TURN LEFT INTO STANGER TAXI RANK AND RETURN WITH PASSENGERS USING THE SAME ROUTE. 12.27 KZPRERC2763465 - JOZINI TO MABIBI FROM JOZINI TAXI RANK TURN RIGHT INTO P532, TURN RIGHT INTO P449 AND TURN LEFT INTO D9, TURN RIGHT INTO 1850 UP TO MABIBI AND RETURN USING THE SAME ROUTE. 12.28 KZPRERC2763563 - JOZINI TO EBUHLENI FROM JOZINI TAXI RANK TURN RIGHT INTO PS22 TURN LEFT INTO N2 THEN TURN LEFT INTO D818, TURN RIGHT INTO D180, TURN RIGHT INTO D440, TURN RIGHT D1812 PICK AND DROP AND RETURN USING THE SAME ROUTE. 12.29 KZPRERC2763612 - JOZINI TO MASHAVANE FROM JOZINI TAXI RANK TURN RIGHT INTO P522 OS STRAIGHT UP TO T-JUNCTION THEN TURN LEFT INTO P443, TURN RIGHT INTO P1842 UP TO MASHAVANA PICK AND DROP AND RETURN WITH PASSENGERS USING THE SAME ROUTE. 12.30 KZPRERC276361 - JOZINI TO MASHAVANE FROM JOZINI TAXI RANK TURN RIGHT INTO P522 OS STRAIGHT UP TO T-JUNCTION THEN TURN LEFT INTO P443, TURN RIGHT INTO P248 AND THEN TURN LEFT INTO D187 UP TO MANGOUNGUBEZANA FROM JOZINI TAXI RANK TURN RIGHT INTO P522, TURN RIGHT INTO N2 THEN TURN LEFT INTO D9, TURN RIGHT INTO D21 AND GO STRAIGHT UP B1ZA PICK AND DROP AND RETURN USING THE SAME ROUTE. 12.31	12.22	KZPRERC2763269 - JOZINI TO ULUNDI
12.23 KZPRERC2763318 - JOZINI TO NONGOMA FROM JOZINI TAXI RANK TURN LEFT INTO PS22, TURN LEFT ON N2 THEN TURN RIGHT INTO R618, TURN RIGHT INTO R66 UP TO NONGOMA TAXI RADRO POFF AND RETURN WITH PASSENGERS USING THE SAME ROUTE. 12.24 KZPRERC2763367 - JOZINI TO HLABISA FROM JOZINI TAXI RANK TURN LEFT INTO P522, TURN LEFT INTO N2 THEN TURN RIGHT INTO P450 UP TO HLABISA TAXI RANK DROP OFF AND RETURN WITH PASSENGERS USING THE SAME ROUTE. 12.25 KZPRERC2763416 - JOZINI TO GOLELA FROM JOZINI TAXI RANK TURN LEFT INTO P522, TURN RIGHT INTO N2 AND TURN RIGHT INTO N0 NAME ROAD GRAVELL ROAD UP TO GOLELA AND RETURN USING THE SAME ROUTE. 12.26 KZPRERC2763465 - JOZINI TO STANGER FROM JOZINI TAXI RANK TURN LEFT INTO P522, TURN RIGHT INTO N2 STRAIGHT THEN TURN LEFT INTO N0 NAME ROAD AND TURN LEFT INTO STANGER UP TO STANGER TAXI RANK AND RETURN WITH PASSENGERS USING THE SAME ROUTE. 12.27 KZPRERC2763514 - JOZINI TO MABIBI FROM JOZINI TAXI RANK TURN RIGHT INTO P532, TURN RIGHT INTO P449 AND TURN LEFT INTO D9, TURN RIGHT INTO 1850 UP TO MABIBI AND RETURN USING THE SAME ROUTE. 12.28 KZPRERC2763563 - JOZINI TO MABIBI FROM JOZINI TAXI RANK TURN RIGHT INTO P522 TURN LEFT INTO N2 THEN TURN LEFT INTO D9, TURN RIGHT INTO 1850 UP TO MABIBI AND RETURN USING THE SAME ROUTE. 12.28 KZPRERC2763639 - JOZINI TO BUHLENI FROM JOZINI TAXI RANK TURN LEFT INTO P522 TURN LEFT INTO N2 THEN TURN LEFT INTO R618, TURN LEFT INTO D180, TURN RIGHT INTO D240, TURN RIGHT INTO H522 PC SAME ROUTE. 12.28 KZPRERC2763661 - JOZINI TO MASHAVANE FROM JOZINI TAXI RANK TURN RIGHT INTO P522 GO STRAIGHT UP TO T-JUNCTION THEN TURN LEFT INTO D443, TURN RIGHT INTO P1842 UP TO MASHAVANA PICK AND DROP AND RETURN WITH PASSENGERS USING THE SAME ROUTE. 12.30 KZPRERC2763661 - JOZINI TO MANGOUNGUBEZANA FICK AND DROP AND RETURN USING THE SAME ROUTE WITH PASSENGERS. 12.31 KZPRERC2763769 - JOZINI TO BIVA KLEBE FINTO P522, TURN LEFT INTO N2 THEN TURN LEFT INTO N3, TURN RIGHT INTO D21 AND GO STRAIGHT UP BIZA PICK AND DROP AND RETURN USING THE SAME ROUTE WITH PASSENGERS. 12.31 K		FROM JOZINI TAXI RANK TURN LEFT INTO P522 TURN LEFT INTO N2 THEN TURN RIGHT INTO R618, TURN RIGHT INTO R66 STRAIGHT AND TURN RIGHT
DROP OFF AND RETURN WITH PASSENGERS USING THE SAME ROUTE. 12.24 KZPRERC2763367 - JOZINI TO HLABISA FROM JOZINI TAXI RANK TURN LEFT INTO P522, TURN LEFT INTO N2 THEN TURN RIGHT INTO P450 UP TO HLABISA TAXI RANK DROP OFF AND RETURN WITH PASSENGERS USING THE SAME ROUTE. 12.25 KZPRERC2763416 - JOZINI TO GOLELA FROM JOZINI TAXI RANK TURN LEFT INTO P522, TURN RIGHT INTO N2 AND TURN RIGHT INTO NO NAME ROAD GRAVELL ROAD UP TO GOLELA AND RETURN USING THE SAME ROUTE. 12.26 KZPRERC2763465 - JOZINI TO STANGER FROM JOZINI TAXI RANK TURN LEFT INTO P522, TURN RIGHT INTO N2 STRAIGHT THEN TURN LEFT INTO NO NAME ROAD AND TURN LEFT INTO STANGER UP TO STANGER TAXI RANK AND RETURN WITH PASSENGERS USING THE SAME ROUTE. 12.27 KZPRERC2763514 - JOZINI TO MABIBI FROM JOZINI TAXI RANK TURN RIGHT INTO P532, TURN RIGHT INTO P449 AND TURN LEFT INTO D9, TURN RIGHT INTO 1850 UP TO MABIBI AND RETURN USING THE SAME ROUTE. 12.28 KZPRERC2763563 - JOZINI TO EBUHLENI FROM JOZINI TAXI RANK TURN LEFT INTO P522 TURN LEFT INTO N2 THEN TURN LEFT INTO R618, TURN LEFT INTO D180, TURN RIGHT INTO D240, TURN RIGHT D1812 PICK AND DROP UP TO EBUHLENI AND RETURN USING THE SAME ROUTE. 12.29 KZPRERC2763612 - JOZINI TO MASHAVANE FROM JOZINI TAXI RANK TURN RIGHT INTO P522 GO STRAIGHT UP TO T-JUNCTION THEN TURN LEFT INTO P443, TURN RIGHT INTO P1842 UP TO MASHAVANA PICK AND DROP AND RETURN WITH PASSENGERS USING THE SAME ROUTE. 12.30 KZPRERC2763661 - JOZINI TO MANGQUNGUBEZANA FROM JOZINI TAXI RANK TURN RIGHT INTO P522, TURN LEFT INTO N2 THEN TURN LEFT INTO KING FISH, TURN RIGHT INTO P28 AND THEN TURN LEFT INTO P1887 UP TO MANGQUNGUBEZANA FROM JOZINI TAXI RANK TURN RIGHT INTO P522, TURN LEFT INTO N2 THEN TURN LEFT INTO KING FISH, TURN RIGHT INTO D21 AND GO STRAIGHT UP BIZA PICK AND DROP AND RETURN WITH PASSENGERS USING THE SAME ROUTE WITH PASSENGERS. 12.31 KZPRERC2763710 - JOZINI TO BIVA KLEBE FROM JOZINI TAXI RANK TURN RIGHT INTO P522, TURN RIGHT INTO P449 THEN TURN LEFT INTO D9, TURN RIGHT INTO D14 AND GO STRAIGHT UP BIZA PICK AND DROP AND RETURN USING THE SA	12.23	
12.24 KZPRERC2763367 - JOZINI TO HLABISA FROM JOZINI TAXI RANK TURN LEFT INTO P522, TURN LEFT INTO N2 THEN TURN RIGHT INTO P450 UP TO HLABISA TAXI RANK DROP OFF AND RETURN WITH PASSENGERS USING THE SAME ROUTE. 12.25 KZPRERC2763416 - JOZINI TO GOLELA FROM JOZINI TAXI RANK TURN LEFT INTO P522, TURN RIGHT INTO N2 AND TURN RIGHT INTO NO NAME ROAD GRAVELL ROAD UP TO GOLELA AND RETURN USING THE SAME ROUTE. 12.26 KZPRERC2763465 - JOZINI TO STANGER FROM JOZINI TAXI RANK TURN LEFT INTO P522, TURN RIGHT INTO N2 STRAIGHT THEN TURN LEFT INTO NO NAME ROAD AND TURN LEFT INTO STANGER UP TO STANGER TAXI RANK AND RETURN WITH PASSENGERS USING THE SAME ROUTE. 12.27 KZPRERC2763514 - JOZINI TO MABIBI FROM JOZINI TAXI RANK TURN RIGHT INTO P532, TURN RIGHT INTO P449 AND TURN LEFT INTO D9, TURN RIGHT INTO 1850 UP TO MABIBI AND RETURN USING THE SAME ROUTE. 12.28 KZPRERC2763563 - JOZINI TO EBUHLENI FROM JOZINI TAXI RANK TURN LEFT INTO P522 TURN LEFT INTO N2 THEN TURN LEFT INTO R618, TURN LEFT INTO D180, TURN RIGHT INTO D240, TURN RIGHT D1812 PICK AND DROP UP TO EBUHLENI AND RETURN USING THE SAME ROUTE. 12.29 KZPRERC2763612 - JOZINI TO MASHAVANE FROM JOZINI TAXI RANK TURN RIGHT INTO P522 SO STRAIGHT UP TO T-JUNCTION THEN TURN LEFT INTO P443, TURN RIGHT INTO P1842 UP TO MASHAVANA PICK AND DROP AND RETURN WITH PASSENGERS USING THE SAME ROUTE. 12.30 KZPRERC2763612 - JOZINI TO MASHQUNGUBEZANA FROM JOZINI TAXI RANK TURN LEFT INTO P522, TURN LEFT INTO N2 THEN TURN LEFT INTO KING FISH, TURN RIGHT INTO P2/8 AND THEN TURN LEFT INTO D187 UP TO MANGQUNGUBEZANA PICK AND DROP AND RETURN WITH PASSENGERS USING THE SAME ROUTE WITH PASSENGERS. 12.31 KZPRERC2763710 - JOZINI TO BIVA KLEBE FROM JOZINI TAXI RANK TURN RIGHT INTO P522, TURN RIGHT INTO P449 THEN TURN LEFT INTO N9, TURN RIGHT INTO D21 AND GO STRAIGHT UP BIZA PICK AND DROP AND RETURN USING THE SAME ROUTE WITH PASSENGERS. 12.32 KZPRERC2763710 - JOZINI TO MANGAL RESERVE AND DROP AND RETURN USING THE SAME ROUTE WITH PASSENGERS. 12.33 KZPRERC2763710 - JOZINI TO MANGAL RESERVE AND DROP AND RE		FROM JOZINI TAXI RANK TURN LEFT INTO P522, TURN LEFT ON N2 THEN TURN RIGHT INTO R618, TURN RIGHT INTO R66 UP TO NONGOMA TAXI RANK DROP OFF AND RETURN WITH PASSENGERS USING THE SAME ROLLTE
12.25 KZPRERC2763416 - JOZINI TO GOLELA FROM JOZINI TAXI RANK TURN LEFT INTO P522, TURN RIGHT INTO N2 AND TURN RIGHT INTO NO NAME ROAD GRAVELL ROAD UP TO GOLELA AND RETURN USING THE SAME ROUTE. 12.26 KZPRERC2763465 - JOZINI TO STANGER FROM JOZINI TAXI RANK TURN LEFT INTO P522, TURN RIGHT INTO N2 STRAIGHT THEN TURN LEFT INTO NO NAME ROAD AND TURN LEFT INTO STANGER UP TO STANGER UP TO STANGER TAXI RANK AND RETURN WITH PASSENGERS USING THE SAME ROUTE. 12.27 KZPRERC2763514 - JOZINI TO MABIBI FROM JOZINI TAXI RANK TURN RIGHT INTO P532, TURN RIGHT INTO P449 AND TURN LEFT INTO D9, TURN RIGHT INTO 1850 UP TO MABIBI AND RETURN USING THE SAME ROUTE. 12.28 KZPRERC2763563 - JOZINI TO EBUHLENI FROM JOZINI TAXI RANK TURN LEFT INTO P522 TURN LEFT INTO N2 THEN TURN LEFT INTO R618, TURN LEFT INTO D180, TURN RIGHT INTO D240, TURN RIGHT INTO P132 PICK AND DROP UP TO EBUHLENI AND RETURN USING THE SAME ROUTE. 12.29 KZPRERC2763612 - JOZINI TO MASHAVANE FROM JOZINI TAXI RANK TURN RIGHT INTO P522 GO STRAIGHT UP TO T-JUNCTION THEN TURN LEFT INTO P443, TURN RIGHT INTO P1842 UP TO MASHAVANA PICK AND DROP AND RETURN WITH PASSENGERS USING THE SAME ROUTE. 12.30 KZPRERC2763661 - JOZINI TO MANGUNGUBEZANA FROM JOZINI TAXI RANK TURN LEFT INTO P522, TURN LEFT INTO N2 THEN TURN LEFT INTO KING FISH, TURN RIGHT INTO P2/8 AND THEN TURN LEFT INTO N3/87 UP TO MANGUNGUBEZANA PICK AND DROP AND RETURN WITH PASSENGERS 12.31 KZPRERC2763710 - JOZINI TO BIVA KLEBE FROM JOZINI TAXI RANK TURN RIGHT INTO P522, TURN RIGHT INTO N49 THEN TURN LEFT INTO D9, TURN RIGHT INTO D21 AND GO STRAIGHT UP BIZA PICK AND DROP AND RETURN USING THE SAME ROUTE WITH PASSENGERS. 12.32 KZPRERC2763759 - JOZINI TO MANABA FROM JOZINI TAXI RANK TURN RIGHT INTO P522 TURN RIGHT INTO P449 THEN TURN LEFT INTO D9, TURN RIGHT INTO D21 AND GO STRAIGHT UP BIZA PICK AND DROP AND RETURN USING THE SAME ROUTE. 12.32 KZPRERC2763759 - JOZINI TO MANABA FROM JOZINI TAXI RANK TURN RIGHT INTO P522 TURN RIGHT INTO P449 THEN TURN LEFT INTO D9, TURN RIGHT INTO D1850 TURN RIGHT INTO D1850 TURN RIGHT	12.24	
FROM JOZINI TAXI RANK TURN LEFT INTO P522, TURN RIGHT INTO N2 AND TURN RIGHT INTO NO NAME ROAD GRAVELL ROAD UP TO GOLELA AND RETURN USING THE SAME ROUTE. 12.26 KZPRERC2763465 - JOZINI TO STANGER FROM JOZINI TAXI RANK TURN LEFT INTO P522, TURN RIGHT INTO N2 STRAIGHT THEN TURN LEFT INTO NO NAME ROAD AND TURN LEFT INTO STANGER UP TO STANGER TAXI RANK AND RETURN WITH PASSENGERS USING THE SAME ROUTE. 12.27 KZPRERC2763514 - JOZINI TO MABIBI FROM JOZINI TAXI RANK TURN RIGHT INTO P532, TURN RIGHT INTO P449 AND TURN LEFT INTO D9, TURN RIGHT INTO 1850 UP TO MABIBI AND RETURN USING THE SAME ROUTE. 12.28 KZPRERC2763563 - JOZINI TO EBUHLENI FROM JOZINI TAXI RANK TURN LEFT INTO P522 TURN LEFT INTO N2 THEN TURN LEFT INTO R618, TURN LEFT INTO D180, TURN RIGHT INTO D240, TURN RIGHT D1812 PICK AND DROP UP TO EBUHLENI AND RETURN USING THE SAME ROUTE. 12.29 KZPRERC2763612 - JOZINI TO MASHAVANE FROM JOZINI TAXI RANK TURN RIGHT INTO P522 GO STRAIGHT UP TO T-JUNCTION THEN TURN LEFT INTO P443, TURN RIGHT INTO P1842 UP TO MASHAVANA PICK AND DROP AND RETURN WITH PASSENGERS USING THE SAME ROUTE. 12.30 KZPRERC2763661 - JOZINI TO MANGQUNGUBEZANA FROM JOZINI TAXI RANK TURN LEFT INTO P522, TURN LEFT INTO N2 THEN TURN LEFT INTO KING FISH, TURN RIGHT INTO P2/8 AND THEN TURN LE INTO D1887 UP TO MANGQUNGUBEZANA PICK AND DROP AND RETURN USING THE SAME ROUTE WITH PASSENGERS. 12.31 KZPRERC2763760 - JOZINI TO BIVA KLEBE FROM JOZINI TAXI RANK TURN RIGHT INTO P522, TURN RIGHT INTO P449 THEN TURN LEFT INTO D9, TURN RIGHT INTO D21 AND GO STRAIGHT UP BIZA PICK AND DROP AND RETURN USING THE SAME ROUTE. 12.32 KZPRERC2763759 - JOZINI TO MANABA FROM JOZINI TAXI RANK TURN RIGHT INTO P522 TURN RIGHT INTO P449 THEN TURN LEFT INTO D9, TURN RIGHT INTO D1850 TURN RIGHT INTO D521 TURN RIGHT INTO D449 THEN TURN LEFT INTO D9, TURN RIGHT INTO D1850 TURN RIGHT INTO D521 TURN RIGHT INTO D449 THEN TURN LEFT INTO D9, TURN RIGHT INTO D1850 TURN RIGHT INTO D521 TURN RIGHT INTO D449 THEN TURN LEFT INTO D9, TURN RIGHT INTO D1850 TURN RIGHT INTO D521 TURN RIGHT INTO D44		
12.26 KZPRERC2763465 - JOZINI TO STANGER FROM JOZINI TAXI RANK TURN LEFT INTO P522, TURN RIGHT INTO N2 STRAIGHT THEN TURN LEFT INTO NO NAME ROAD AND TURN LEFT INTO STANGER UP TO STANGER TAXI RANK AND RETURN WITH PASSENGERS USING THE SAME ROUTE. 12.27 KZPRERC2763514 - JOZINI TO MABIBI FROM JOZINI TAXI RANK TURN RIGHT INTO P532, TURN RIGHT INTO P449 AND TURN LEFT INTO D9, TURN RIGHT INTO 1850 UP TO MABIBI AND RETURN USING THE SAME ROUTE. 12.28 KZPRERC2763563 - JOZINI TO EBUHLENI FROM JOZINI TAXI RANK TURN LEFT INTO P522 TURN LEFT INTO N2 THEN TURN LEFT INTO R618, TURN LEFT INTO D180, TURN RIGHT INTO D240, TURN RIGHT D1812 PICK AND DROP UP TO EBUHLENI AND RETURN USING THE SAME ROUTE. 12.29 KZPRERC2763612 - JOZINI TO MASHAVANE FROM JOZINI TAXI RANK TURN RIGHT INTO P522 GO STRAIGHT UP TO T-JUNCTION THEN TURN LEFT INTO P443, TURN RIGHT INTO P1842 UP TO MASHAVANA PICK AND DROP AND RETURN WITH PASSENGERS USING THE SAME ROUTE. 12.30 KZPRERC2763661 - JOZINI TO MANGQUNGUBEZANA FROM JOZINI TAXI RANK TURN LEFT INTO P522, TURN LEFT INTO N2 THEN TURN LEFT INTO KING FISH, TURN RIGHT INTO P2/8 AND THEN TURN LE INTO D1887 UP TO MANGQUNGUBEZANA PICK AND DROP AND RETURN USING THE SAME ROUTE WITH PASSENGERS. 12.31 KZPRERC2763710 - JOZINI TO BIVA KLEBE FROM JOZINI TAXI RANK TURN RIGHT INTO P522, TURN RIGHT INTO P449 THEN TURN LEFT INTO D9, TURN RIGHT INTO D21 AND GO STRAIGHT UP BIZA PICK AND DROP AND RETURN USING THE SAME ROUTE. 12.32 KZPRERC2763759 - JOZINI TO MANABA FROM JOZINI TAXI RANK TURN RIGHT INTO P522 TURN RIGHT INTO P449 THEN TURN LEFT INTO D9, TURN RIGHT INTO D1850 TURN RIGHT INTO D18	12.25	KZPRERC2763416 - JOZINI TO GOLELA
FROM JOZINI TAXI RANK TURN LEFT INTO P522, TURN RIGHT INTO N2 STRAIGHT THEN TURN LEFT INTO NO NAME ROAD AND TURN LEFT INTO STANGER UP TO STANGER TAXI RANK AND RETURN WITH PASSENGERS USING THE SAME ROUTE. 12.27 KZPRERC2763514 - JOZINI TO MABIBI FROM JOZINI TAXI RANK TURN RIGHT INTO P532, TURN RIGHT INTO P449 AND TURN LEFT INTO D9, TURN RIGHT INTO 1850 UP TO MABIBI AND RETURN USING THE SAME ROUTE. 12.28 KZPRERC2763563 - JOZINI TO EBUHLENI FROM JOZINI TAXI RANK TURN LEFT INTO P522 TURN LEFT INTO N2 THEN TURN LEFT INTO R618, TURN LEFT INTO D180, TURN RIGHT INTO D240, TURN RIGHT D1812 PICK AND DROP UP TO EBUHLENI AND RETURN USING THE SAME ROUTE. 12.29 KZPRERC2763612 - JOZINI TO MASHAVANE FROM JOZINI TAXI RANK TURN RIGHT INTO P522 GO STRAIGHT UP TO T-JUNCTION THEN TURN LEFT INTO P443, TURN RIGHT INTO P1842 UP TO MASHAVANA PICK AND DROP AND RETURN WITH PASSENGERS USING THE SAME ROUTE. 12.30 KZPRERC2763661 - JOZINI TO MANGQUNGUBEZANA FROM JOZINI TAXI RANK TURN LEFT INTO P522, TURN LEFT INTO N2 THEN TURN LEFT INTO KING FISH, TURN RIGHT INTO P2/8 AND THEN TURN LE INTO D1887 UP TO MANGQUNGUBEZANA PICK AND DROP AND RETURN USING THE SAME ROUTE WITH PASSENGERS. 12.31 KZPRERC2763710 - JOZINI TO BIVA KLEBE FROM JOZINI TAXI RANK TURN RIGHT INTO P522, TURN RIGHT INTO P449 THEN TURN LEFT INTO D9, TURN RIGHT INTO D21 AND GO STRAIGHT UP BIZA PICK AND DROP AND RETURN USING THE SAME ROUTE. 12.32 KZPRERC2763759 - JOZINI TO MANABA FROM JOZINI TAXI RANK TURN RIGHT INTO P522 TURN RIGHT INTO P449 THEN TURN LEFT INTO D9, TURN RIGHT INTO D1850 TURN RIGHT INTO D1620 TURN RIGHT INTO D1620 TURN RIGHT INTO D1620 TURN RIGHT INTO D1620 TURN RIGHT INTO D1650 TURN RIGHT INTO		FROM JOZINI TAXI RANK TURN LEFT INTO P522, TURN RIGHT INTO N2 AND TURN RIGHT INTO NO NAME ROAD GRAVELL ROAD UP TO GOLELA AND RETURN USING THE SAME ROUTE.
12.27 KZPRERC2763514 - JOZINI TO MABIBI FROM JOZINI TAXI RANK TURN RIGHT INTO P532, TURN RIGHT INTO P449 AND TURN LEFT INTO D9, TURN RIGHT INTO 1850 UP TO MABIBI AND RETURN USING THE SAME ROUTE. 12.28 KZPRERC2763563 - JOZINI TO EBUHLENI FROM JOZINI TAXI RANK TURN LEFT INTO P522 TURN LEFT INTO N2 THEN TURN LEFT INTO R618, TURN LEFT INTO D180, TURN RIGHT INTO D240, TURN RIGHT D1812 PICK AND DROP UP TO EBUHLENI AND RETURN USING THE SAME ROUTE. 12.29 KZPRERC2763612 - JOZINI TO MASHAVANE FROM JOZINI TAXI RANK TURN RIGHT INTO P522 GO STRAIGHT UP TO T-JUNCTION THEN TURN LEFT INTO P443, TURN RIGHT INTO P1842 UP TO MASHAVANA PICK AND DROP AND RETURN WITH PASSENGERS USING THE SAME ROUTE. 12.30 KZPRERC2763661 - JOZINI TO MANGQUNGUBEZANA FROM JOZINI TAXI RANK TURN LEFT INTO P522, TURN LEFT INTO N2 THEN TURN LEFT INTO KING FISH, TURN RIGHT INTO P2/8 AND THEN TURN LE INTO D1887 UP TO MANGQUNGUBEZANA PICK AND DROP AND RETURN USING THE SAME ROUTE WITH PASSENGERS. 12.31 KZPRERC2763710 - JOZINI TO BIVA KLEBE FROM JOZINI TAXI RANK TURN RIGHT INTO P522, TURN RIGHT INTO P449 THEN TURN LEFT INTO D9, TURN RIGHT INTO D21 AND GO STRAIGHT UP BIZA PICK AND DROP AND RETURN USING THE SAME ROUTE. 12.32 KZPRERC2763759 - JOZINI TO MANABA FROM JOZINI TAXI RANK TURN RIGHT INTO P522 TURN RIGHT INTO P449 THEN TURN LEFT INTO D9, TURN RIGHT INTO D1850 TURN RIGHT INTO D18	12.26	KZPRERC2763465 - JOZINI TO STANGER
12.27 KZPRERC2763514 - JOZINI TO MABIBI FROM JOZINI TAXI RANK TURN RIGHT INTO P532, TURN RIGHT INTO P449 AND TURN LEFT INTO D9, TURN RIGHT INTO 1850 UP TO MABIBI AND RETURN USING THE SAME ROUTE. 12.28 KZPRERC2763563 - JOZINI TO EBUHLENI FROM JOZINI TAXI RANK TURN LEFT INTO P522 TURN LEFT INTO N2 THEN TURN LEFT INTO R618, TURN LEFT INTO D180, TURN RIGHT INTO D240, TURN RIGHT D1812 PICK AND DROP UP TO EBUHLENI AND RETURN USING THE SAME ROUTE. 12.29 KZPRERC2763612 - JOZINI TO MASHAVANE FROM JOZINI TAXI RANK TURN RIGHT INTO P522 GO STRAIGHT UP TO T-JUNCTION THEN TURN LEFT INTO P443, TURN RIGHT INTO P1842 UP TO MASHAVANA PICK AND DROP AND RETURN WITH PASSENGERS USING THE SAME ROUTE. 12.30 KZPRERC2763661 - JOZINI TO MANGQUNGUBEZANA FROM JOZINI TAXI RANK TURN LEFT INTO P522, TURN LEFT INTO N2 THEN TURN LEFT INTO KING FISH, TURN RIGHT INTO P2/8 AND THEN TURN LE INTO D1887 UP TO MANGQUNGUBEZANA PICK AND DROP AND RETURN USING THE SAME ROUTE WITH PASSENGERS. 12.31 KZPRERC2763710 - JOZINI TO BIVA KLEBE FROM JOZINI TAXI RANK TURN RIGHT INTO P522, TURN RIGHT INTO P449 THEN TURN LEFT INTO D9, TURN RIGHT INTO D21 AND GO STRAIGHT UP BIZA PICK AND DROP AND RETURN USING THE SAME ROUTE. 12.32 KZPRERC2763759 - JOZINI TO MANABA FROM JOZINI TAXI RANK TURN RIGHT INTO P522 TURN RIGHT INTO P449 THEN TURN LEFT INTO D9, TURN RIGHT INTO D1850 T		
FROM JOZINI TAXI RANK TURN RIGHT INTO P532, TURN RIGHT INTO P449 AND TURN LEFT INTO D9, TURN RIGHT INTO 1850 UP TO MABIBI AND RETURN USING THE SAME ROUTE. 12.28 KZPRERC2763563 - JOZINI TO EBUHLENI FROM JOZINI TAXI RANK TURN LEFT INTO P522 TURN LEFT INTO N2 THEN TURN LEFT INTO R618, TURN LEFT INTO D180, TURN RIGHT INTO D240, TURN RIGHT D1812 PICK AND DROP UP TO EBUHLENI AND RETURN USING THE SAME ROUTE. 12.29 KZPRERC2763612 - JOZINI TO MASHAVANE FROM JOZINI TAXI RANK TURN RIGHT INTO P522 GO STRAIGHT UP TO T-JUNCTION THEN TURN LEFT INTO P443, TURN RIGHT INTO P1842 UP TO MASHAVANA PICK AND DROP AND RETURN WITH PASSENGERS USING THE SAME ROUTE. 12.30 KZPRERC2763661 - JOZINI TO MANGQUNGUBEZANA FROM JOZINI TAXI RANK TURN LEFT INTO P522, TURN LEFT INTO N2 THEN TURN LEFT INTO KING FISH, TURN RIGHT INTO P2/8 AND THEN TURN LE INTO D1887 UP TO MANGQUNGUBEZANA PICK AND DROP AND RETURN USING THE SAME ROUTE WITH PASSENGERS. 12.31 KZPRERC2763710 - JOZINI TO BIVA KLEBE FROM JOZINI TAXI RANK TURN RIGHT INTO P522, TURN RIGHT INTO P449 THEN TURN LEFT INTO D9, TURN RIGHT INTO D21 AND GO STRAIGHT UP BIZA PICK AND DROP AND RETURN USING THE SAME ROUTE. 12.32 KZPRERC2763759 - JOZINI TO MANABA FROM JOZINI TAXI RANK TURN RIGHT INTO P522 TURN RIGHT INTO P449 THEN TURN LEFT INTO D9, TURN RIGHT INTO D1850 TURN RIGHT INTO D18	12.27	
 12.28 KZPRERC2763563 - JOZINI TO EBUHLENI FROM JOZINI TAXI RANK TURN LEFT INTO P522 TURN LEFT INTO N2 THEN TURN LEFT INTO R618, TURN LEFT INTO D180, TURN RIGHT INTO D240, TURN RIGHT D1812 PICK AND DROP UP TO EBUHLENI AND RETURN USING THE SAME ROUTE. 12.29 KZPRERC2763612 - JOZINI TO MASHAVANE		FROM JOZINI TAXI RANK TURN RIGHT INTO P532, TURN RIGHT INTO P449 AND TURN LEFT INTO D9, TURN RIGHT INTO 1850 UP TO MABIBI AND
FROM JOZINI TAXI RANK TURN LEFT INTO P522 TURN LEFT INTO N2 THEN TURN LEFT INTO R618, TURN LEFT INTO D180, TURN RIGHT INTO D240, TURN RIGHT D1812 PICK AND DROP UP TO EBUHLENI AND RETURN USING THE SAME ROUTE. 12.29 KZPRERC2763612 - JOZINI TO MASHAVANE FROM JOZINI TAXI RANK TURN RIGHT INTO P522 GO STRAIGHT UP TO T-JUNCTION THEN TURN LEFT INTO P443, TURN RIGHT INTO P1842 UP TO MASHAVANA PICK AND DROP AND RETURN WITH PASSENGERS USING THE SAME ROUTE. 12.30 KZPRERC2763661 - JOZINI TO MANGQUNGUBEZANA FROM JOZINI TAXI RANK TURN LEFT INTO P522, TURN LEFT INTO N2 THEN TURN LEFT INTO KING FISH, TURN RIGHT INTO P2/8 AND THEN TURN LE INTO D1887 UP TO MANGQUNGUBEZANA PICK AND DROP AND RETURN USING THE SAME ROUTE WITH PASSENGERS. 12.31 KZPRERC2763710 - JOZINI TO BIVA KLEBE FROM JOZINI TAXI RANK TURN RIGHT INTO P522, TURN RIGHT INTO P449 THEN TURN LEFT INTO D9, TURN RIGHT INTO D21 AND GO STRAIGHT UP BIZA PICK AND DROP AND RETURN USING THE SAME ROUTE. 12.32 KZPRERC2763759 - JOZINI TO MANABA FROM JOZINI TAXI RANK TURN RIGHT INTO P522 TURN RIGHT INTO P449 THEN TURN LEFT INTO D9, TURN RIGHT INTO D1850 TURN RIGHT INTO D1	12.28	
 12.29 KZPRERC2763612 - JOZINI TO MASHAVANE FROM JOZINI TAXI RANK TURN RIGHT INTO P522 GO STRAIGHT UP TO T-JUNCTION THEN TURN LEFT INTO P443, TURN RIGHT INTO P1842 UP TO MASHAVANA PICK AND DROP AND RETURN WITH PASSENGERS USING THE SAME ROUTE. 12.30 KZPRERC2763661 - JOZINI TO MANGQUNGUBEZANA FROM JOZINI TAXI RANK TURN LEFT INTO P522, TURN LEFT INTO N2 THEN TURN LEFT INTO KING FISH, TURN RIGHT INTO P2/8 AND THEN TURN LEIT INTO D1887 UP TO MANGQUNGUBEZANA PICK AND DROP AND RETURN USING THE SAME ROUTE WITH PASSENGERS. 12.31 KZPRERC2763710 - JOZINI TO BIVA KLEBE FROM JOZINI TAXI RANK TURN RIGHT INTO P522, TURN RIGHT INTO P449 THEN TURN LEFT INTO D9, TURN RIGHT INTO D21 AND GO STRAIGHT UP BIZA PICK AND DROP AND RETURN USING THE SAME ROUTE. 12.32 KZPRERC2763759 - JOZINI TO MANABA FROM JOZINI TAXI RANK TURN RIGHT INTO P522 TURN RIGHT INTO P449 THEN TURN LEFT INTO D9, TURN RIGHT INTO D1850 TURN RIGHT INTO D1 		FROM JOZINI TAXI RANK TURN LEFT INTO P522 TURN LEFT INTO N2 THEN TURN LEFT INTO R618, TURN LEFT INTO D180, TURN RIGHT INTO D240,
MASHAVANA PICK AND DROP AND RETURN WITH PASSENGERS USING THE SAME ROUTE. 12.30 KZPRERC2763661 - JOZINI TO MANGQUNGUBEZANA FROM JOZINI TAXI RANK TURN LEFT INTO P522, TURN LEFT INTO N2 THEN TURN LEFT INTO KING FISH, TURN RIGHT INTO P2/8 AND THEN TURN LEINTO D1887 UP TO MANGQUNGUBEZANA PICK AND DROP AND RETURN USING THE SAME ROUTE WITH PASSENGERS. 12.31 KZPRERC2763710 - JOZINI TO BIVA KLEBE FROM JOZINI TAXI RANK TURN RIGHT INTO P522, TURN RIGHT INTO P449 THEN TURN LEFT INTO D9, TURN RIGHT INTO D21 AND GO STRAIGHT UP BIZA PICK AND DROP AND RETURN USING THE SAME ROUTE. 12.32 KZPRERC2763759 - JOZINI TO MANABA FROM JOZINI TAXI RANK TURN RIGHT INTO P522 TURN RIGHT INTO P449 THEN TURN LEFT INTO D9, TURN RIGHT INTO D1850 TURN RIGHT INTO D1	12.29	
 12.30 KZPRERC2763661 - JOZINI TO MANGQUNGUBEZANA FROM JOZINI TAXI RANK TURN LEFT INTO P522, TURN LEFT INTO N2 THEN TURN LEFT INTO KING FISH, TURN RIGHT INTO P2/8 AND THEN TURN LEFT INTO D1887 UP TO MANGQUNGUBEZANA PICK AND DROP AND RETURN USING THE SAME ROUTE WITH PASSENGERS. 12.31 KZPRERC2763710 - JOZINI TO BIVA KLEBE FROM JOZINI TAXI RANK TURN RIGHT INTO P522, TURN RIGHT INTO P449 THEN TURN LEFT INTO D9, TURN RIGHT INTO D21 AND GO STRAIGHT UP BIZA PICK AND DROP AND RETURN USING THE SAME ROUTE. 12.32 KZPRERC2763759 - JOZINI TO MANABA FROM JOZINI TAXI RANK TURN RIGHT INTO P522 TURN RIGHT INTO P449 THEN TURN LEFT INTO D9, TURN RIGHT INTO D1850 TURN RIGHT INTO D1 		
INTO D1887 UP TO MANGQUNGUBEZANA PICK AND DROP AND RETURN USING THE SAME ROUTE WITH PASSENGERS. 12.31 KZPRERC2763710 - JOZINI TO BIVA KLEBE FROM JOZINI TAXI RANK TURN RIGHT INTO P522, TURN RIGHT INTO P449 THEN TURN LEFT INTO D9, TURN RIGHT INTO D21 AND GO STRAIGHT UP BIZA PICK AND DROP AND RETURN USING THE SAME ROUTE. 12.32 KZPRERC2763759 - JOZINI TO MANABA FROM JOZINI TAXI RANK TURN RIGHT INTO P522 TURN RIGHT INTO P449 THEN TURN LEFT INTO D9, TURN RIGHT INTO D1850 TURN RIGHT INTO D1	12.30	
12.31 KZPRERC2763710 - JOZINI TO BIVA KLEBE FROM JOZINI TAXI RANK TURN RIGHT INTO P522, TURN RIGHT INTO P449 THEN TURN LEFT INTO D9, TURN RIGHT INTO D21 AND GO STRAIGHT UP BIZA PICK AND DROP AND RETURN USING THE SAME ROUTE. 12.32 KZPRERC2763759 - JOZINI TO MANABA FROM JOZINI TAXI RANK TURN RIGHT INTO P522 TURN RIGHT INTO P449 THEN TURN LEFT INTO D9, TURN RIGHT INTO D1850 TURN RIGHT INTO D1		FROM JOZINI TAXI RANK TURN LEFT INTO P522, TURN LEFT INTO N2 THEN TURN LEFT INTO KING FISH, TURN RIGHT INTO P2/8 AND THEN TURN LEFT INTO D1887 UP TO MANGQUNGUBEZANA PICK AND DROP AND RETURN USING THE SAME ROUTE WITH PASSENGERS.
BIZA PICK AND DROP AND RETURN USING THE SAME ROUTE. 12.32 KZPRERC2763759 - JOZINI TO MANABA FROM JOZINI TAXI RANK TURN RIGHT INTO P522 TURN RIGHT INTO P449 THEN TURN LEFT INTO D9, TURN RIGHT INTO D1850 TURN RIGHT INTO D1	12.31	
FROM JOZINI TAXI RANK TURN RIGHT INTO P522 TURN RIGHT INTO P449 THEN TURN LEFT INTO D9, TURN RIGHT INTO D1850 TURN RIGHT INTO D1		FROM JOZINI TAXI RANK TURN RIGHT INTO P522, TURN RIGHT INTO P449 THEN TURN LEFT INTO D9, TURN RIGHT INTO D21 AND GO STRAIGHT UP TO BIZA PICK AND DROP AND RETURN USING THE SAME ROUTE.
	12.32	KZPRERC2763759 - JOZINI TO MANABA
		FROM JOZINI TAXI RANK TURN RIGHT INTO P522 TURN RIGHT INTO P449 THEN TURN LEFT INTO D9, TURN RIGHT INTO D1850 TURN RIGHT INTO D1862 UP TO MANABA PICK AND DROP AND RETURN USING THE SAME ROUTE AND RETURN WITH PASSENGERS.



LGKZNG12-2019-JUN REGION: ALL

12.33	KZPRERC2763808 - JOZINI TO MKHONJENI
	FROM JOZINI TAXI RANK TURN RIGHT INTO P522, TURN RIGHT INTO P449 THEN TURN LEFT INTO D9 STRAIGHT UP TO MKHONJANENI PICK AND DROP AND RETURN BACK WITH PASSENGERS.
12.34	KZPRERC2763857 - JOZINI TO GERMISTON
	FROM JOZINI TAXI RANK TURN LEFT INTO P522 TURN RIGHT INTO N2 PASS PONGOLA, PIET RETIEF, ERMELO JOIN N17 TURN RIGHT INTO R29 PASS BETHAL TRICHARD, KINROSS, LEANDRA JOIN R51 PAUL KRUGER HOUFWEG, TURN LEFT INTO R21 VOORTREKKER PASS BENONI TURN LEFT INTO R21 UP TO GERMISTONE TAXI RANK AND RETURN USING THE SAME ROUTE WITH PASSENGERS.
12.35	KZPRERC2763906 - JOZINI TO NQUTSHINI
	FROM JOZINI TAXI RANK TURN LEFT INTO P522, TURN RIGHT INTO N2 TURN LEFT INTO ZULUNYANA THEN LEFT INTO R22, TURN RIGHT INTO D675 UP TO NQUTSHINI PICK AND DROP AND RETURN USING THE SAME ROUTE.
12.36	KZPRERC2763955 - JOZINI TO VRYHEID
	FROM JOZINI TAXI RANK TURN LEFT INTO P522, TURN RIGHT INTO N2, TURN LEFT INTO R69, TURN LEFT INTO R66 THEN TURN RIGHT AT TOTAL GARAGE UP TO VRYHEID TAXI RANK DROP OFF AND RETURN BACK WITH PASSENGERS USING THE SAME ROUTE.
12.37	KZPRERC2764004 - JOZINI TO DURBAN
	FROM JOZINI TAXI RANK TURN LEFT INTO P522, TURN LEFT INTO N2 PASS MKHUZE, HLUHLUWE, MTUBATUBA, RICHARDS BAY TURN RIGHT TO EMPANGENI, MTHUNZINI, GINGINDLOVU, STANGER, UMHLALI, SHAKASKRAAL, TONGAAT, VERULAM, MOUNT EDGECOMBE, AVOCA TO DURBAN AND RETURN WITH PASSENGERS USING THE SAME ROUTE.
12.38	KZPRERC2764053 - JOZINI TO KLERKDORP
	FROM JOZINI TAXI RANK TURN LEFT INTO P522, TURN RIGHT INTO N2 STRAIGHT TO PONGOLA, PIET RETIEF, ERMELO TURN RIGHT TO R23, TURN LEFT TO R21, TURN RIGHT TO R11, TURN LEFT TO MURRAY STREET, R29 TO BETHAL TURN LEFT TO R29 TRIOCHARD, KINROSE ALEXANDRA TURN LEFT TO R50, TURN RIGHT TO N17, TURN LEFT N3 TURN LEFT TO N12, TURN LEFT TO UNDERSON DROP OFF AND RETURN WITH PASSENGERS USING THE SAME ROUTE.
12.39	KZPRERC2764102 - JOZINI TO WELKOM
	FROM JOZINI TAXI RANK TURN LEFT INTO P522 TURN RIGHT INTO N2 STRAIGHT INTO PONGOLA, PIET RETIEF TURN RIGHT TO R23, TURN LEFT R21 THEN TURN RIGHT R11, TURN LEFT TO MURRAY STREET R29 TO BETHAL, TRICHARD, KINROSS, ALENDRA, DEVON, SPRING N17 TURN LEFT TO N3 THEN TURN LEFT TO N12 CALTONVILLE, POTCHEFSTROOM TO WELKOM TAXI RANK DROP OFF AND RETURN WITH PASSENGERS USING THE SAME ROUTE.
12.40	KZPRERC2764151 - JOZINI TO NDONSA
	FROM JOZINI TAXI RANK TURN RIGHT INTO P522 TURN RIGHT TO P449 PICK AND DROP AND RETURN USING THE SAME ROUTE PICK AND DROP.
12.41	KZPRERC2764200 - JOZINI TO MABUYAKHULU
	FROM JOZINI TAXI RANK TURN RIGHT INTO P522 TURN LEFT TO P443 TO MABUYAKHULU PICK AND DROP AND RETURN ON THE SAME ROUTE.
12.42	KZPRERC2764249 - JOZINI TO EKUKHANYENI
	FROM JOZINI TAXI RANK TURN RIGHT INTO P522, TURN LEFT INTO P443 STRAIGHT UP TO BHAMBANANA TURN RIGHT TO D1842 PICK AND DROP AND RETURN ON THE SAME ROUTE.
12.43	KZPRERC2764298 - JOZINI TO EMANYISENI
	FROM JOZINI TAXI RANK TURN RIGHT INTO P522 TURN LEFT INTO P443 TO D1841 MANYISENI CLINIC AND RETURN WITH THE SAME ROUTE PICK AND DROP.
12.44	KZPRERC2764347 - JOZINI TO BHAMBANANI
	FROM JOZINI TAXI RANK TURN RIGHT INTO P522 STRAIGHT TURN LEFT INTO P443 BHAMBANANI THEN RIGHT INTO D2375 UP TO BHAMBANANI PICK AND DROP AND RETURN WITH PASSENGERS USING THE SAME ROUTE.
12.45	KZPRERC2764396 - JOZINI TO JOZINI MALL
	FROM JOZINI TAXI RANK TURN RIGHT INTO P522 THEN TURN RIGHT ON THE T-JUNCTION STRAIGHT UP TO JOZINI MALL TAXI RANK PICK AND DROP AND RETURN USING THE SAME ROUTE.
12.46	KZPRERC2764445 - JOZINI TO MBOZA
	FROM JOZINI TAXI RANK TURN RIGHT INTO P522 TURN RIGHT INTO JOZINI MALL ROAD PASS MALL, TURN LEFT INTO P1834 STRAIGHT PASS MJINDI FARM GO STRAIGHT UP TO MBOZA PICK AND DROP AND RETURN USING THE SAME ROUTE.
12.47	KZPRERC2764494 - JOZINI TO MSIYANE
	FROM JOZINI TAXI RANK TURN RIGHT INTO P522 STRAIGHT THEN TURN LEFT INTO D850 UP TO MSIYANE PICK AND DROP AND RETURN WITH PASSENGERS USING THE SAME ROUTE.



LGKZNG12-2019-JUN

1)	Application Number: APP0050336	2)	Gazette Number: LGKZNG12-2019-JUN		
3)	Applicant: MF GUMEDE ID NO. 5810035558086 Association: MASIBAMBISANE TAXI OWNERS ASSOCIATION	4)	Applicant Address: P.O. BOX 134 JOZINI KWAZULU-NATAL		
5)	Existing Licence Holder: NOT APPLICABLE ID NO. NOT APPLICABLE	6)	3969 Existing Licence Holder Address: NOT APPLICABLE		
7)	Type of application: ADD AUTHORISATIONS/ROUTES	8)	Operating Licence Number: LGKZN0603000293		
9)	Vehicle Type: MINIBUS	10)	1 X 14 (SEATED) + 0 (STANDING)		
11)	Region: UMKHANYAKUDE				
12.1	KZPRERC2762926 - JOZINI TO HLUHLUWE				
	FROM JOZINI TAXI RANK TURN LEFT SRAIGHT WITH JOZINI ROAD AND C PASSENGERS USING THE SAME ROUTE.	ON N2 TURN	N LEFT STRAIGHT TO HLUHLUWE TAXI RANK AND RETURN WITH		
12.2	KZPRERC2762975 - JOZINI TO MTUBATUBA				
	FROM JOZINI TO MTUBATUBA TAXI RANK USING EAGLE TURN LEFT ON USING THE SAME ROUTE.	N2 TURN LI	EFT INTO R102 TO MTUBATUBA AND RETURN WITH PASSENGER		
12.3	KZPRERC2763024 - JOZINI TO EMPANGENI				
	FROM JOZINI TAXI RANK TURN LEFT INTO P522 TURN LEFT INTO N2 STF P475 STRAIGHT AND TURN LEFT INTO MAIN ROAD THEN TURN RIGHT IN PASSENGERS USING THE SAME ROUTE.				
12.4	KZPRERC2763465 - JOZINI TO STANGER				
	FROM JOZINI TAXI RANK TURN LEFT INTO P522, TURN RIGHT INTO N2 S STANGER UP TO STANGER TAXI RANK AND RETURN WITH PASSENGER				
12.5	KZPRERC2764004 - JOZINI TO DURBAN				
	FROM JOZINI TAXI RANK TURN LEFT INTO P522, TURN LEFT INTO N2 PA EMPANGENI, MTHUNZINI, GINGINDLOVU, STANGER, UMHLALI, SHAKASK RETURN WITH PASSENGERS USING THE SAME ROUTE.				



LGKZNG12-2019-JUN

1)	Application Number: APP0080885	2)	Gazette Number: LGKZNG12-2019-JUN	
3)	Applicant: KMA HLABISA	4)	Applicant Address:	
	ID NO. 5710125731082 Association: MASIBAMBISANE TAXI OWNERS ASSOCIATION	-	P.O. BOX 509 MKUZE	
	ASSOCIATION: WASIDAWDIOANE TAXI OWNERS ASSOCIATION		KWAZULU-NATAL	
			3965	
5)	Existing Licence Holder: NOT APPLICABLE	6)	Existing Licence Holder Address:	
′	ID NO. NOT APPLICABLE	,	NOT APPLICABLE	
7)	Type of application: ADD AUTHORISATIONS/ROUTES	8)	Operating Licence Number: LGKZN0603000074	
9)	Vehicle Type: MINIBUS	10)	1 X 15 (SEATED) + 0 (STANDING)	
11)	Region: UMKHANYAKUDE			
12.1	KZPRERC2762240 - JOZINI TO MBAZWANA			
	FROM JOZINI TAXI RANK TO MBAZWANA TURN RIGHT INTO P444, TURN RIG SAME ROUTE.	SHT INTO	P444 TO MBAZWANA AND RETURN, PICK AND DROP USING THE	
12.2	KZPRERC2762289 - JOZINI TO MSELENI			
	FROM JOZINI TAXI RANK TO MSELENI TURN RIGHT INTO P444 TO MSELENI ROUTE.	D1885 P	ICK AND DROP AND RETURN, PICK AND DROP USING THE SAME	
12.3	KZPRERC2762338 - JOZINI TO KWAJOBE			
	FROM JOZINI TAXI RANK TO KWAJOBE TURN RIGHT INTO P444 TURN RIGH	T INTO D	820 TO KWAJOBE PICK AND DROP AND RETURN BACK AND DROP	
10.1	OFF USING THE SAME ROUTE.			
12.4	KZPRERC2762387 - JOZINI TO GUJINI			
12.5	FROM JOZINI TAXI RANK TO GUJINI TURN RIGHT INTO A1138 GUJINI PICK A KZPRERC2762436 - JOZINI TO MHLEKAZI	ND DRO	P AND RETURN USING THE SAME ROUTE.	
12.5		7 TO MI	LEVAZI AND DETUDN ON THE CAME DOUTE DICK AND DOOD	
12.6	FROM JOZINI TAXI RANK TO MHLEKAZI MKUZE P-2-8 TURN LEFT INTO D188 KZPRERC2762485 - JOZINI TO VELAKUKHANYA	7 TO MH	LEKAZI AND RETURN ON THE SAME ROUTE PICK AND DROP.	
	FROM JOZINI TAXI RANK TO VELAKUKHANYA MKUZE N2 TURN LEFT INTO D	1464 THE	IN LEET INTO DAGA TURN RIGHT INTO P2.8 TURN LEET INTO A1160	
	TURN RIGHT INTO A1153 TO VELAKUKHANYA AND RETURN PICK AND DRO			
12.7	KZPRERC2762534 - JOZINI TO TSHANENI			
	FROM JOZINI TAXI RANK TO TSHANENI P2-8 TURN RIGHT INTO P236 TURN SAME ROUTE.	LEFT INT	O D1823 TO MAVELA PICK AND DROP AND RETURN USING THE	
12.8	KZPRERC2762583 - JOZINI TO MAVELA			
	FROM JOZINI TAXI RANK TO MAVELA STORE P2-8 TURN RIGHT INTO P236 T DROP ON THE SAME ROUTE.	URN LE	FT INTO K1823 TO MAVELA PICK AND DROP AND RETURN PICK AND	
12.9	KZPRERC2762632 - JOZINI TO PONGOLA			
	FROM JOZINI TAXI RANK TO PONGOLA TURN LEFT FROM TAXI RANK STRA RETURN USING THE SAME ROUTE.	IGHT AN	D TURN RIGHT INTO N2 TO PONGOLA TOWN PICK AND DROP AND	
12.10	KZPRERC2762681 - JOZINI TO KWASIKHEMELELE			
	FROM JOZINI TAXI RANK TO KWASIKHEMELELE JOZINI N2 TURN RIGHT P52 KWASIKHEMELELE PICK AND DROP AND RETURN USING THE SAME ROUTE		RIGHT INTO P449 LEFT D9 TURN D1834 AND GO STRAIGHT TO	
12.11	KZPRERC2762730 - JOZINI TO EKUHLEHLENI			
	FROM JOZINI TAXI RANK TO EKUHLEHLENI JOZINI N2 TURN RIGHT P522 BH	AMBANA	NA TURN LEFT P443 TO D1841 TURN LEFT TO D1911 EKUHLEHLENI	
12.12	CLINIC PICK AND DHOP AND HETURN USING THE SAME HOUTE. KZPRERC2762779 - JOZINI TO MANYISENI			
	FROM JOZINI TAXI RANK TO MANYISENI CLINIC JOZINI N2 TURN RIGHT AT I AND DROP AND RETURN USING THE SAME ROUTE.	ВНАМВА	NANA TURN LEFT INTO P443 TO D1841 TO MANYISENI CLINIC PICK	
12.13	KZPRERC2762828 - JOZINI TO INGWAVUMA			
	FROM JOZINI TAXI RANK TO INGWAYUMA JOZINI N2 TURN RIGHT INTO P52: AND RETURN USING THE SAME ROUTE.	2 BHAME	IANANA TURN LEFT INTO P443 TO INGWAVUMA PICK AND DROP	
	JOZINI TO INGWAVUMA (ALTERNATIVE) FROM JOZINI TAXI RANK TURN RIGHT INTO P522 TURN RIGHT INTO P522 T	IRNIE	T INTO D850 TURN LEFT INTO D1837 TO INGWAVI IMA PICK AND	
10.14	DROP AND RETURN USING THE SAME ROUTE.	OTHIN LLIF	THE SEE TOTAL ELT THE STOP TO INCHAPA VOINATION AND	
12.14	KZPRERC2762877 - JOZINI TO NDUMO			
	FROM JOZINI TAXI RANK TURN RIGHT INTO P522 BHAMBANANA TURN RIGHRETURN WITH PASSENGERS ON THE SAME ROUTE.	IT INTO	P443 TURN LEFT INTO P435 UP TO NDUMO PICK AND DROP AND	
12.15	KZPRERC2762926 - JOZINI TO HLUHLUWE			
	FROM JOZINI TAXI RANK TURN LEFT SRAIGHT WITH JOZINI ROAD AND ON	N2 TURN	LEFT STRAIGHT TO HLUHLUWE TAXI RANK AND RETURN WITH	
	PASSENGERS USING THE SAME ROUTE.			



LGKZNG12-2019-JUN

	Trovince of twazara natar
12.16	KZPRERC2762975 - JOZINI TO MTUBATUBA
	FROM JOZINI TO MTUBATUBA TAXI RANK USING EAGLE TURN LEFT ON N2 TURN LEFT INTO R102 TO MTUBATUBA AND RETURN WITH PASSENGER USING THE SAME ROUTE.
12.17	KZPRERC2763024 - JOZINI TO EMPANGENI
	FROM JOZINI TAXI RANK TURN LEFT INTO P522 TURN LEFT INTO N2 STRAIGHT PASS HLUHLUWE, MTUBATUBA STRAIGHT THEN TURN RIGHT INTO P475 STRAIGHT AND TURN LEFT INTO MAIN ROAD THEN TURN RIGHT INTO TANNER ROAD UP TO B-RANK TAXI RANK AND RETURN WITH PASSENGERS USING THE SAME ROUTE.
12.18	KZPRERC2763073 - JOZINI TO MKHUZE
	FROM JOZINI TAXI RANK LEFT INTO N2 TAKE LEFT INTO KINGFISH LEFT INTO KLEBE UP TO MKHUZE TAXI RANK AND RETURN WITH PASSENGERS USING THE SAME ROUTE.
12.19	KZPRERC2763122 - JOZINI TO KWANGWANASE
	FROM JOZINI TAXI RANK TURN RIGHT INTO P522 IN T-JUCTION TURN RIGHT INTO P443 STRAIGHT TO KWANGWANASE TAXI RANK AND RETURN WITH PASSENGERS USING THE SAME ROUTE.
12.20	KZPRERC2763171 - JOZINI TO CALTONVILLE
	FROM JOZINI TAXI RANK TURN LEFT INTO P522, TURN RIGHT INTO N2 STRAIGHT PASS PONGOLA STRAIGHT PASS PIET RITIEF PASS ERMELO JOIN N17 TURN RIGHT INTO N3 STRAIGHT, TURN LEFT INTO R29 STRAIGHT PASS KLERSDORP THEN TURN RIGHT INTO R23 UP TO CARLTONVILLE AND RETURN WITH PASSENGERS USING THE SAME ROUTE.
12.21	KZPRERC2763220 - JOZINI TO JOHANNESBURG
	FROM JOZINI TAXI RANK TURN LEFT INTO P522 TURN RIGHT INTO N2 STRAIGHT INTO PONGOLA, PIET RETIEF TURN RIGHT TO R23, TURN LEFT TO MURRAY STREET R29 TO BETHAL, TRICHARD, KINROSE DEVON SPRINGS, TURN RIGHT R51, PAUL KRUGER HOOFWEG, TURN LEFT TO VOORTREKKER TO BENONI RANK, TURN LEFT TO R21 TO BOKSBURG TURN RIGHT TO R29, OR ERMELO JOIN N17 STRAIGHT THEN TURN RIGHT INTO N3 STRAIGHT, TURN RIGHT INTO M2, TURN LEFT INTO RISSIK AND THEN TURN RIGHT DEVILLIERS TO PARK CITY AND RETURN OR TURN TO JOE SLOVO TURN LEFT TO WOLMARANE TURN LEFT HARRISSON TURN LEFT DEVILLIERS TO PARK CITY AND RETURN WITH PASSENGERS.
	JOZINI TO JOHANNESBURG (ALTERNATIVE)
	FROM JOZINI TAXI RANK TURN LEFT INTO P522 TURN RIGHT INTO N2 STRAIGHT INTO PONGOLA, PIET RETIEF TURN RIGHT TO R23, TURN LEFT R21 THEN TURN RIGHT R11, TURN LEFT TO MURRAY STREET R29 TO BETHAL, TRICHARD, KINROSE ALENDRA AND SPRINGS N17 TURN RIGHT VYFDELAAN R29, TURN RIGHT R51PAUL KRUGER HOOFWEG TURN LEFT TO BENONI R29 TURN LEFT TO VOORTREKKER STRAIGHT TO BENONI TAXI RANK TURN TO PIANTATION STREET M2, TURN LEFT TO RISSIK TURN RIGHT DEVILLIES TO PARK CITY IN JOHANNESBURG OR TURN LEFT JOE SLOVO, TURN LEFT TO WOLMARNE AND TURN LEFT HARRISSION TO DE VILLIES TO PARK CITY IN JOHANNESBURG AND RETURN WITH PASSENGERS USING THE SAME ROUTES.
12.22	KZPRERC2763269 - JOZINI TO ULUNDI
	FROM JOZINI TAXI RANK TURN LEFT INTO P522 TURN LEFT INTO N2 THEN TURN RIGHT INTO R618, TURN RIGHT INTO R66 STRAIGHT AND TURN RIGHT AGAIN IN PRINCESS MAGOGO UP TO ULUNDI TAXI RANK DROP OFF AND RETURN WITH PASSENGERS USING THE SAME ROUTE.
12.23	KZPRERC2763318 - JOZINI TO NONGOMA
	FROM JOZINI TAXI RANK TURN LEFT INTO P522, TURN LEFT ON N2 THEN TURN RIGHT INTO R618, TURN RIGHT INTO R66 UP TO NONGOMA TAXI RANK DROP OFF AND RETURN WITH PASSENGERS USING THE SAME ROUTE.
12.24	KZPRERC2763367 - JOZINI TO HLABISA
	FROM JOZINI TAXI RANK TURN LEFT INTO P522, TURN LEFT INTO N2 THEN TURN RIGHT INTO P450 UP TO HLABISA TAXI RANK DROP OFF AND RETURN WITH PASSENGERS USING THE SAME ROUTE.
12.25	KZPRERC2763416 - JOZINI TO GOLELA
	FROM JOZINI TAXI RANK TURN LEFT INTO P522, TURN RIGHT INTO N2 AND TURN RIGHT INTO NO NAME ROAD GRAVELL ROAD UP TO GOLELA AND RETURN USING THE SAME ROUTE.
12.26	KZPRERC2763465 - JOZINI TO STANGER
	FROM JOZINI TAXI RANK TURN LEFT INTO P522, TURN RIGHT INTO N2 STRAIGHT THEN TURN LEFT INTO NO NAME ROAD AND TURN LEFT INTO STANGER UP TO STANGER TAXI RANK AND RETURN WITH PASSENGERS USING THE SAME ROUTE.
12.27	KZPRERC2763514 - JOZINI TO MABIBI
	FROM JOZINI TAXI RANK TURN RIGHT INTO P532, TURN RIGHT INTO P449 AND TURN LEFT INTO D9, TURN RIGHT INTO 1850 UP TO MABIBI AND RETURN USING THE SAME ROUTE.
12.28	KZPRERC2763563 - JOZINI TO EBUHLENI
	FROM JOZINI TAXI RANK TURN LEFT INTO P522 TURN LEFT INTO N2 THEN TURN LEFT INTO R618, TURN LEFT INTO D180, TURN RIGHT INTO D240, TURN RIGHT D1812 PICK AND DROP UP TO EBUHLENI AND RETURN USING THE SAME ROUTE.
12.29	KZPRERC2763612 - JOZINI TO MASHAVANE
	FROM JOZINI TAXI RANK TURN RIGHT INTO P522 GO STRAIGHT UP TO T-JUNCTION THEN TURN LEFT INTO P443, TURN RIGHT INTO P1842 UP TO MASHAVANA PICK AND DROP AND RETURN WITH PASSENGERS USING THE SAME ROUTE.
12.30	KZPRERC2763661 - JOZINI TO MANGQUNGUBEZANA
	FROM JOZINI TAXI RANK TURN LEFT INTO P522, TURN LEFT INTO N2 THEN TURN LEFT INTO KING FISH, TURN RIGHT INTO P2/8 AND THEN TURN LEFT INTO D1887 UP TO MANGQUNGUBEZANA PICK AND DROP AND RETURN USING THE SAME ROUTE WITH PASSENGERS.
12.31	KZPRERC2763710 - JOZINI TO BIVA KLEBE
	FROM JOZINI TAXI RANK TURN RIGHT INTO P522, TURN RIGHT INTO P449 THEN TURN LEFT INTO D9, TURN RIGHT INTO D21 AND GO STRAIGHT UP TO BIZA PICK AND DROP AND RETURN USING THE SAME ROUTE.
12.32	KZPRERC2763759 - JOZINI TO MANABA
	FROM JOZINI TAXI RANK TURN RIGHT INTO P522 TURN RIGHT INTO P449 THEN TURN LEFT INTO D9, TURN RIGHT INTO D1850 TURN RIGHT INTO D1882 UP TO MANABA PICK AND DROP AND RETURN USING THE SAME ROUTE AND RETURN WITH PASSENGERS.



LGKZNG12-2019-JUN REGION: ALL

FROM JOZINI TAXI RANK TURN RIGHT INTO P522, TURN RIGHT INTO P449 THEN TURN LEFT INTO D9 STRAIGHT UP TO MKHONJANEN P AND RETURN BACK WITH PASSENGERS. 12.34 KZPPERC2789857 - JOZINI TO GERMISTON FROM JOZINI TAXI RANK TURN LEFT INTO P522 TURN RIGHT INTO N2 PASS PONGOLA, PIET RETIEF, EBMELO JOIN N17 TURN RIGHT INTO P141 TURN LIGHT INTO P141 TURN L	K AND DROP
FROM JOZINI TAXI RANK TURN LEFT INTO P\$22 TURN RIGHT INTO N2 PASS PONGOLA, PIET RETIEF, ERMELO JOIN N17 TURN RIGHT INT BETHAL TRICHARD, KINROSS, LEANDRA JOIN R51 PAUL KRUGER HOUFWEG, TURN LEFT INTO R21 VOORTREKKER PASS BENONI TURI R21 UP TO GERMISTONE TAXI RANK AND RETURN USING THE SAME ROUTE WITH PASSENGERS. 12.35 KZPRERC2763906 - JOZINI TO NQUTSHINI FROM JOZINI TAXI RANK TURN LEFT INTO PS22, TURN RIGHT INTO N2 TURN LEFT INTO ZULUNYANA THEN LEFT INTO R22, TURN RIGHT TO NOUTSHINI PICK AND DROP AND BETURN USING THE SAME ROUTE. 12.36 KZPRERC2763955 - JOZINI TO VRYHEID FROM JOZINI TAXI RANK TURN LEFT INTO PS22, TURN RIGHT INTO N2. TURN LEFT INTO R89, TURN LEFT INTO R89 TURN RIGHT ROUTE. 12.37 KZPRERC2764004 - JOZINI TO DURBAN FROM JOZINI TAXI RANK TURN LEFT INTO PS22, TURN RIGHT INTO N2. TURN LEFT INTO R89, TURN LEFT INTO R89 TURN RIGHT ROUTE. 12.38 KZPRERC2764004 - JOZINI TO DURBAN FROM JOZINI TAXI RANK TURN LEFT INTO PS22, TURN RIGHT INTO N2 PASS MKHUZE, HLUHLUWE, MTUBATUBA, RICHARDS BAY TURN RIGHT ROUTE. 12.38 KZPRERC2764053 - JOZINI TO KLERKDORP FROM JOZINI TAXI RANK TURN LEFT INTO PS22, TURN RIGHT INTO N2 PASS MKHUZE, HLUHLUWE, MTUBATUBA, RICHARDS BAY TURN RIGHT TO REFERENCE USING THE SAME ROUTE. 12.38 KZPRERC2764053 - JOZINI TO KLERKDORP FROM JOZINI TAXI RANK TURN LEFT INTO PS22, TURN RIGHT INTO N2 STRAIGHT TO PONGOLA, PIET RETIEF, ERMELO TURN RIGHT TO LEFT TO R80, TURN RIGHT TO R11, TURN LEFT TO MURRAY STREET, R29 TO BETHAL TURN LEFT TO R29 TRICCHARD, KINROSE ALEXA LEFT TO R80, TURN RIGHT TO N17, TURN LEFT TO MURRAY STREET F, R29 TO BETHAL TURN LEFT TO R29 TRICCHARD, KINROSE ALEXA LEFT TO R80, TURN RIGHT TO N17, TURN LEFT TO MURRAY STREET F, R29 TO BETHAL TURN LEFT TO R29 TRICCHARD, KINROSE ALEXA LEFT TO R80, TURN RIGHT TO N17, TURN LEFT TO MURRAY STREET F, R29 TO BETHAL TRICCHARD, KINROSS, ALENDRA, DEVON, SPRING N17 TURN. THEN TURN LIGHT TO N12 CALTONVILLE, POTCHEFSTROOM TO WELKOM TAXI RANK TURN RIGHT TIN PASSENGERS USING ROUTE. 12.40 KZPRERC2764102 - JOZINI TO WELKOM FROM JOZINI TAXI RANK TURN R	
BETHAL TRICHARD, KINROSS, LEANDRA JOIN R51 PAUL KRUGER HOUFWEG, TURN LEFT INTO R21 VOORTREKKER PASS BENONI TURI R21 UP TO GERMISTONE TAXI RANK AND RETURN USING THE SAME ROUTE WITH PASSENGERS. KZPRERC2763906 - JOZINI TO NQUTSHINI PASSENGERS. KZPRERC2763906 - JOZINI TO NQUTSHINI PROM DETURN USING THE SAME ROUTE. 12.36 KZPRERC2763955 - JOZINI TO VRYHEID FROM JOZINI TAXI RANK TURN LEFT INTO PS22, TURN RIGHT INTO N2 TURN LEFT INTO D89, TURN LEFT INTO R82, TURN RIGHT TO R01 JOZINI TAXI RANK TURN LEFT INTO PS22, TURN RIGHT INTO N2, TURN LEFT INTO R89, TURN LEFT INTO R86 THEN TURN RIGHT AGARAGE UP TO VRYHEID TAXI RANK DROP OFF AND RETURN BACK WITH PASSENGERS USING THE SAME ROUTE. 12.37 KZPRERC2764004 - JOZINI TO DURBAN FROM JOZINI TAXI RANK TURN LEFT INTO PS22, TURN LEFT INTO N2 PASS MKHUZE, HLUHLUWE, MTUBATUBA, RICHARDS BAY TURN RIEBERDANGEN, MTHURZNI, GINGINDLOVU, STANGER, UMHLALI, SHAKASKRAAL, TONGAAT, VERULAM, MOUNT EDGECOMBE, AVOCA TO ERETURN WITH PASSENGERS USING THE SAME ROUTE. 12.38 KZPRERC2764063 - JOZINI TO KLERKDORP FROM JOZINI TAXI RANK TURN LEFT TO PS22, TURN RIGHT INTO N2 STRAIGHT TO PONGOLA, PIET RETIEF, ERMELO TURN RIGHT TO R11, TURN LEFT TO MURRAY STREET, R29 TO BETHAL TURN LEFT TO R29 TRIOCHARD, KINROSE ALEXA LEFT TO R80, TURN RIGHT TO R11, TURN LEFT TO MURRAY STREET, R29 TO BETHAL TURN LEFT TO R29 TRIOCHARD, KINROSE ALEXA LEFT TO R80, TURN RIGHT TO N11, TURN LEFT TO MURRAY STREET, R29 TO BETHAL, TURN LEFT TO R29 TRIOCHARD, KINROSE ALEXA LEFT TO R80, TURN RIGHT TO R11, TURN LEFT TO MURRAY STREET R29 TO BETHAL, TRICHARD, KINROSE, ALENDRA, DEVON, SPRING N17 TURN LEFT TO MURRAY STREET R29 TO BETHAL, TRICHARD, KINROSE, ALENDRA, DEVON, SPRING N17 TURN THEN TURN RIGHT TO N12 CALTONVILLE, POTCHEFSTROOM TO WELKOM TAXI RANK DOPO OFF AND RETURN WITH PASSENGERS USIN ROUTE. 12.40 KZPRERC2764102 - JOZINI TO MONOSA FROM JOZINI TAXI RANK TURN RIGHT INTO PS22 TURN RIGHT TO P443 TO MABUYAKHULU PICK AND DROP AND RETURN WITH THE SAME ROUTE. 12.41 KZPRERC2764296 - JOZINI TO EMANYISENI FROM JOZINI TAXI RANK TUR	
FROM JOZINI TAXI RANK TURN LEFT INTO P522, TURN RIGHT INTO N2 TURN LEFT INTO ZULUNYANA THEN LEFT INTO R22, TURN RIGHT TO NOUTSHINI PICK AND DROP AND RETURN USING THE SAME ROUTE. 12.36 KZPRERC2763955 - JOZINI TO VRYHEID TO YEAR PICK AND DROP AND RETURN USING THE SAME ROUTE. FROM JOZINI TAXI RANK TURN LEFT INTO P522, TURN RIGHT INTO N2, TURN LEFT INTO R69, TURN LEFT INTO R66 THEN TURN RIGHT A GARAGE UP TO VRYHEID TAXI RANK DROP OFF AND RETURN BACK WITH PASSENGERS USING THE SAME ROUTE. 12.37 KZPRERC2764004 - JOZINI TO DURBAN FROM JOZINI TAXI RANK TURN LEFT INTO P522, TURN LEFT INTO N2 PASS MKHUZE, HLUHLUWE, MTUBATUBA, RICHARDS BAY TURN RIEMPANGEN, MTHUNZINI, GINGINDLOVU, STANGER, UMHLALI, SHAKASKRAAL, TONGAAT, VERULAM, MOUNT EDGECOMBE, AVOCA TO CRETURN WITH PASSENGERS USING THE SAME ROUTE. 12.38 KZPRERC2764053 - JOZINI TO KLERKDORP FROM JOZINI TAXI RANK TURN LEFT INTO P522, TURN RIGHT INTO N2 STRAIGHT TO PONGOLA, PIET RETIEF, ERMELD TURN RIGHT TO RETURN WITH PASSENGERS USING THE SAME ROUTE. 12.39 KZPRERC2764102 - JOZINI TO MILEFT INTO MURRAY STREET, R28 TO BETHAL TURN LEFT TO R29 TRIOCHARD, KINROSE ALEXA LEFT TO R60, TURN RIGHT TO N17, TURN LEFT TO MURRAY STREET, R28 TO BETHAL TURN LEFT TO DR29 TRIOCHARD, KINROSE ALEXA LEFT TO R60, TURN RIGHT TO N17, TURN LEFT TO MURRAY STREET R29 TO BETHAL, TRICHARD, KINROSE, ALENDRA, DEVON, SPRING N17 TURN LITHEN TURN RIGHT FI N1, TURN LEFT TO MURRAY STREET R29 TO BETHAL, TRICHARD, KINROSE, ALENDRA, DEVON, SPRING N17 TURN LITH THEN TURN RIGHT FI N1, TURN LEFT TO MURRAY STREET R29 TO BETHAL, TRICHARD, KINROSE, ALENDRA, DEVON, SPRING N17 TURN LITH TO N2 STRAIGHT WINN LEFT WORLD RAD STRAIGHT WINN HER PASSENGERS USING THE SAME ROUTE. 12.40 KZPRERC2764151 - JOZINI TO NDONSA FROM JOZINI TAXI RANK TURN RIGHT INTO P522 TURN RIGHT TO P449 PICK AND DROP AND RETURN WITH PASSENGERS USING THE SAME ROUTE. 12.41 KZPRERC2764290 - JOZINI TO DEWLKHANYENI FROM JOZINI TAXI RANK TURN RIGHT INTO P522 TURN LEFT INTO P443 TO MABUYAKHULU PICK AND DROP AND RETURN WITH THE SAME ROUTE. 12.42 KZ	
TO NQUTSHINI PICK AND DROP AND RETURN USING THE SAME ROUTE. 12.36 KZPRERC2763955 - JOZINI TO VRYHEID FROM JOZINI TAXI RANK TURN LEFT INTO PS22, TURN RIGHT INTO N2, TURN LEFT INTO R69, TURN LEFT INTO R66 THEN TURN RIGHT A GARAGE UP TO VRYHEID TAXI RANK DROP OFF AND RETURN BACK WITH PASSENGERS USING THE SAME ROUTE. 12.37 KZPRERC2764004 - JOZINI TO DURBAN FROM JOZINI TAXI RANK TURN LEFT INTO PS22, TURN LEFT INTO N2 PASS MIKHUZE, HLUHLUWE, MTUBATUBA, RICHARDS BAY TURN RIEMPANGENI, MTHUNZINI, GINGINDLOVU, STANGER, UMHLALI, SHAKASKRAAL, TONGAAT, VERULAM, MOUNT EDGECOMBE, AVOCA TO DESTRICT OF MACHINE AND SENCERS USING THE SAME ROUTE. 12.38 KZPRERC2764053 - JOZINI TO KLERKDORP FROM JOZINI TAXI RANK TURN LEFT INTO PS22, TURN RIGHT INTO N2 STRAIGHT TO PONGOLA, PIET RETIEF, ERMELO TURN RIGHT TO LEFT TO R80, JURN RIGHT TO R19, TURN LEFT TO MURRAY STREET, R29 TO BETHAL TURN LEFT TO R29 TRIOCHARD, KINROSE ALEXA LEFT TO R60, TURN RIGHT TO N17, TURN LEFT TO MURRAY STREET, R29 TO BETHAL TURN LEFT TO R29 TRIOCHARD, KINROSE ALEXA LEFT TO R60, TURN RIGHT TO N17, TURN LEFT TO STURN LEFT TO N12, TURN LEFT TO UNDERSON DROP OFF AND RETURN WITH PASSE THE SAME ROUTE. 12.39 KZPRERC2764102 - JOZINI TO WELKOM FROM JOZINI TAXI RANK TURN LEFT INTO PS22 TURN RIGHT INTO N2 STRAIGHT INTO PONGOLA, PIET RETIEF TURN RIGHT TO R23, TURN THEN TURN RIGHT TO N12 CALTONVILLE, POTCHEFSTROOM TO WELKOM TAXI RANK DROP OFF AND RETURN WITH PASSENGERS USIN ROUTE. 12.40 KZPRERC2764102 - JOZINI TO MODONSA FROM JOZINI TAXI RANK TURN RIGHT INTO PS22 TURN RIGHT TO P449 PICK AND DROP AND RETURN WITH PASSENGERS USIN ROUTE. 12.41 KZPRERC2764200 - JOZINI TO MODONSA 12.42 KZPRERC2764291 - JOZINI TO MABUYAKHULU FROM JOZINI TAXI RANK TURN RIGHT INTO PS22 TURN LEFT TO P443 TO MABUYAKHULU PICK AND DROP AND RETURN ON THE SAME ROUTE. 12.42 KZPRERC2764298 - JOZINI TO EMANYISENI FROM JOZINI TAXI RANK TURN RIGHT INTO PS22 TURN LEFT INTO P443 STRAIGHT UP TO BHAMBANAN TURN RIGHT TO D1842 PICK AND RETURN ON THE SAME ROUTE. 12.43 KZPRERC2764399 - JOZINI TO EMANYISENI	
FROM JOZINI TAXI RANK TURN LEFT INTO P522, TURN RIGHT INTO N2, TURN LEFT INTO R69, TURN LEFT INTO R66 THEN TURN RIGHT A GARAGE UP TO VRYHEID TAXI RANK DROP OFF AND RETURN BACK WITH PASSENGERS USING THE SAME ROUTE. 12.37 KZPRERC2764004 - JOZINI TO DURBAN FROM JOZINI TAXI RANK TURN LEFT INTO P522, TURN LEFT INTO N2 PASS MKHUZE, HLUHLUWE, MTUBATUBA, RICHARDS BAY TURN RI EMPANGENI, MTHUNZINI, GINGINDLOVU, STANGER, UMHLALI, SHAKASKRAAL, TONGAAT, VERULAM, MOUNT EDGECOMBE, AVOCA TO D RETURN WITH PASSENGERS USING THE SAME ROUTE. 12.38 KZPRERC2764033 - JOZINI TO KLERKDORP FROM JOZINI TAXI RANK TURN LEFT INTO P522, TURN RIGHT INTO N2 STRAIGHT TO PONGOLA, PIET RETIEF, ERMELO TURN RIGHT TO LEFT TO R81, TURN RIGHT TO R11, TURN LEFT TO MURRAY STREET, R29 TO BETHAL TURN LEFT TO R29 TRICCHARD, KINROSE ALEXA LEFT TO R80, TURN RIGHT TO N17, TURN LEFT TO MURRAY STREET, R29 TO BETHAL TURN LEFT TO R29 TRICCHARD, KINROSE ALEXA LEFT TO R80, TURN RIGHT TO N17, TURN LEFT N3 TURN LEFT TO N12, TURN LEFT TO UNDERSON DROP OFF AND RETURN WITH PASSI THE SAME ROUTE. 12.39 KZPRERC2764102 - JOZINI TO WELKOM FROM JOZINI TAXI RANK TURN LEFT INTO P522 TURN RIGHT INTO N2 STRAIGHT INTO PONGOLA, PIET RETIEF TURN RIGHT TO R23, TUR THEN TURN LEFT TO N12 CALTONVILLE, POTCHEFSTROOM TO WELKOM TAXI RANK DROP OFF AND RETURN WITH PASSENGERS USIN ROUTE. 12.40 KZPRERC2764151 - JOZINI TO NDONSA FROM JOZINI TAXI RANK TURN RIGHT INTO P522 TURN RIGHT TO P449 PICK AND DROP AND RETURN USING THE SAME ROUTE PICK AN RETURN ON THE SAME ROUTE. 12.41 KZPRERC2764200 - JOZINI TO MABUYAKHULU FROM JOZINI TAXI RANK TURN RIGHT INTO P522 TURN LEFT TO P443 TO MABUYAKHULU PICK AND DROP AND RETURN ON THE SAME ROUTE FROM JOZINI TAXI RANK TURN RIGHT INTO P522 TURN LEFT INTO P443 STRAIGHT UP TO BHAMBANANA TURN RIGHT TO D1842 PICK A RETURN ON THE SAME ROUTE. 12.43 KZPRERC2764298 - JOZINI TO EMANYISENI FROM JOZINI TAXI RANK TURN RIGHT INTO P522 STRAIGHT TURN LEFT INTO P443 BHAMBANANI THEN RIGHT INTO D2375 UP TO BHAMI AND DROP AND RETURN WITH PASSENGERS USING THE SAME ROU	NTO D675 UP
12.37 KZPRERC2764004 - JOZINI TO DURBAN FROM JOZINI TAXI RANK DROP OFF AND RETURN BACK WITH PASSENGERS USING THE SAME ROUTE. 12.38 KZPRERC2764004 - JOZINI TO DURBAN FROM JOZINI TAXI RANK TURN LEFT INTO P522, TURN LEFT INTO N2 PASS MKHUZE, HLUHLUWE, MTUBATUBA, RICHARDS BAY TURN RIEMPANGENI, MTHUNZINI, GINGINDLOVU, STANGER, UMHLALI, SHAKASKRAAL, TONGAAT, VERULAM, MOUNT EDGECOMBE, AVOCA TO DESTRUIN WITH PASSENGERS USING THE SAME ROUTE. 12.38 KZPRERC2764063 - JOZINI TO KLERKDORP FROM JOZINI TAXI RANK TURN LEFT INTO P522, TURN RIGHT INTO N2 STRAIGHT TO PONGOLA, PIET RETIEF, ERMELO TURN RIGHT TO LEFT TO R21, TURN RIGHT TO R11, TURN LEFT TO MURRAY STREET, R29 TO BETHAL TURN LEFT TO R29 TRIOCHARD, KINROSE ALEXA LEFT TO R21, TURN RIGHT TO N17, TURN LEFT N3 TURN LEFT TO N12, TURN LEFT TO UNDERSON DROP OFF AND RETURN WITH PASSITE SAME ROUTE. 12.39 KZPRERC2764102 - JOZINI TO WELKOM FROM JOZINI TAXI RANK TURN LEFT INTO P522 TURN RIGHT INTO N2 STRAIGHT INTO PONGOLA, PIET RETIEF TURN RIGHT TO R23, TURN THEN TURN LIGHT R11, TURN LEFT TO MURRAY STREET R29 TO BETHAL, TRICHARD, KINROSS, ALENDRA, DEVON, SPRING N17 TURN THEN TURN LIGHT TO N12 CALTONVILLE, POTCHEFSTROOM TO WELKOM TAXI RANK DROP OFF AND RETURN WITH PASSENGERS USIN ROUTE. 12.40 KZPRERC2764151 - JOZINI TO NDONSA FROM JOZINI TAXI RANK TURN RIGHT INTO P522 TURN RIGHT TO P449 PICK AND DROP AND RETURN WITH PASSENGERS USIN RIGHT TO P449 PICK AND DROP AND RETURN ON THE SAME ROUTE PICK AN RETURN ON THE SAME ROUTE. 12.41 KZPRERC2764290 - JOZINI TO MABUYAKHULU FROM JOZINI TAXI RANK TURN RIGHT INTO P522 TURN LEFT TO P443 TO MABUYAKHULU PICK AND DROP AND RETURN ON THE SAME ROUTE. 12.43 KZPRERC2764298 - JOZINI TO EKUKHANYEN FROM JOZINI TAXI RANK TURN RIGHT INTO P522 TURN LEFT INTO P443 STRAIGHT UP TO BHAMBANANA TURN RIGHT TO D1842 PICK AN RETURN ON THE SAME ROUTE. 12.44 KZPRERC2764396 - JOZINI TO BHAMBANANI FROM JOZINI TAXI RANK TURN RIGHT INTO P522 TURN LEFT INTO P443 SHAMBANANI THEN RIGHT INTO D2375 UP TO BHAMBANANI FROM JOZINI TAXI RANK TURN RIGHT INTO P522 STRAIGHT TURN	
FROM JOZINI TAXI RANK TURN LEFT INTO P522. TURN LEFT INTO N2 PASS MKHUZE, HLUHLUWE, MTUBATUBA, RICHARDS BAY TURN RI EMPANGENI, MTHUNZINI, GINGINDLOVU, STANGER, UMHLALI, SHAKASKRAAL, TONGAAT, VERULAM, MOUNT EDGECOMBE, AVOCA TO E RETURN WITH PASSENGERS USING THE SAME ROUTE. 12.38 KZPRERCZ764053 - JOZINI TO KLERKDORP FROM JOZINI TAXI RANK TURN LEFT INTO P522, TURN RIGHT INTO N2 STRAIGHT TO PONGOLA, PIET RETIEF, ERMELO TURN RIGHT TO LEFT TO R21, TURN RIGHT TO R11, TURN LEFT TO MURRAY STREET, R29 TO BETHAL TURN LEFT TO R29 TRICCHARD, KINROSE ALEXA LEFT TO R50, TURN RIGHT TO N17, TURN LEFT N3 TURN LEFT TO N12, TURN LEFT TO UNDERSON DROP OFF AND RETURN WITH PASSE THE SAME ROUTE. 12.39 KZPRERCZ764102 - JOZINI TO WELKOM FROM JOZINI TAXI RANK TURN LEFT INTO P522 TURN RIGHT INTO N2 STRAIGHT INTO PONGOLA, PIET RETIEF TURN RIGHT TO R23, TURN THEN TURN RIGHT R11, TURN LEFT TO MURRAY STREET R29 TO BETHAL, TRICCHARD, KINROSS, ALENDRA, DEVON, SPRING N17 TURN THEN TURN LEFT TO N12 CALTONVILLE, POTCHEFSTROOM TO WELKOM TAXI RANK DROP OFF AND RETURN WITH PASSENGERS USIN ROUTE. 12.40 KZPRERC2764151 - JOZINI TO NDONSA FROM JOZINI TAXI RANK TURN RIGHT INTO P522 TURN RIGHT TO P449 PICK AND DROP AND RETURN USING THE SAME ROUTE PICK AN KZPRERC2764200 - JOZINI TO MABUYAKHULU FROM JOZINI TAXI RANK TURN RIGHT INTO P522 TURN LEFT INTO P443 TO MABUYAKHULU PICK AND DROP AND RETURN ON THE SAME ROUTE. 12.41 KZPRERC2764249 - JOZINI TO EKUKHANYENI FROM JOZINI TAXI RANK TURN RIGHT INTO P522, TURN LEFT INTO P443 STRAIGHT UP TO BHAMBANANA TURN RIGHT TO D1842 PICK AN RETURN ON THE SAME ROUTE. 12.43 KZPRERC2764298 - JOZINI TO EMANYISENI FROM JOZINI TAXI RANK TURN RIGHT INTO P522 STRAIGHT TURN LEFT INTO P443 BHAMBANANI THEN RIGHT INTO D2375 UP TO BHAMBANDI FROM JOZINI TAXI RANK TURN RIGHT INTO P522 STRAIGHT TURN LEFT INTO P443 BHAMBANANI THEN RIGHT INTO D2375 UP TO BHAMBANDI FROM JOZINI TAXI RANK TURN RIGHT INTO P522 STRAIGHT TURN LEFT INTO P443 BHAMBANANI THEN RIGHT INTO D2375 UP TO BHAMBAND DROP AND RETURN WITH PASSENGERS USING THE SAME R	TOTAL
EMPANGENI, MTHUNZINI, GINGINDLOVU, STANGER, UMHLALI, SHAKASKRAAL, TONGAAT, VERULAM, MOUNT EDGECOMBE, AVOCA TO DE RETURN WITH PASSENGERS USING THE SAME ROUTE. 12.38 KZPRERC2764053 - JOZINI TO KLERKDORP FROM JOZINI TAXI RANK TURN LEFT INTO P522, TURN RIGHT INTO N2 STRAIGHT TO PONGOLA, PIET RETIEF, ERMELO TURN RIGHT TO LEFT TO R21, TURN RIGHT TO R11, TURN LEFT TO MURRAY STREET, R29 TO BETHAL TURN LEFT TO R29 TRIOCHARD, KINROSE ALEXA LEFT TO R30, TURN RIGHT TO N17, TURN LEFT TO MURRAY STREET, R29 TO BETHAL TURN LEFT TO R29 TRIOCHARD, KINROSE ALEXA THE SAME ROUTE. 12.39 KZPRERC2764102 - JOZINI TO WELKOM FROM JOZINI TAXI RANK TURN LEFT TION P522 TURN RIGHT INTO N2 STRAIGHT INTO PONGOLA, PIET RETIEF TURN RIGHT TO R23, TURN THEN TURN RIGHT R11, TURN LEFT TO MURRAY STREET R29 TO BETHAL, TRICHARD, KINROSS, ALENDRA, DEVON, SPRING N17 TURN ITHEN TURN RIGHT R11, TURN LEFT TO MURRAY STREET R29 TO BETHAL, TRICHARD, KINROSS, ALENDRA, DEVON, SPRING N17 TURN RIGHT TURN LEFT TO N12 CALTONVILLE, POTCHEFSTROOM TO WELKOM TAXI RANK DROP OFF AND RETURN WITH PASSENGERS USIN ROUTE. 12.40 KZPRERC2764151 - JOZINI TO NDONSA FROM JOZINI TAXI RANK TURN RIGHT INTO P522 TURN RIGHT TO P449 PICK AND DROP AND RETURN USING THE SAME ROUTE PICK AN TERM RIGHT TO P449 PICK AND DROP AND RETURN ON THE SAME ROUTE PICK AN RETURN ON THE SAME ROUTE. 12.41 KZPRERC2764290 - JOZINI TO MABUYAKHULU FROM JOZINI TAXI RANK TURN RIGHT INTO P522, TURN LEFT INTO P443 STRAIGHT UP TO BHAMBANANA TURN RIGHT TO D1842 PICK AN RETURN ON THE SAME ROUTE. 12.43 KZPRERC2764298 - JOZINI TO EMANYISENI FROM JOZINI TAXI RANK TURN RIGHT INTO P522 TURN LEFT INTO P443 TO D1841 MANYISENI CLINIC AND RETURN WITH THE SAME ROUTE. 12.44 KZPRERC2764298 - JOZINI TO BHAMBANANI FROM JOZINI TAXI RANK TURN RIGHT INTO P522 STRAIGHT TURN LEFT INTO P443 BHAMBANANI THEN RIGHT INTO D2375 UP TO BHAMIAND DROP AND RETURN WITH PASSENGERS USING THE SAME ROUTE. 12.45 KZPRERC2764396 - JOZINI TO JOZINI MALL	
FROM JOZINI TAXI RANK TURN LEFT INTO P522, TURN RIGHT INTO N2 STRAIGHT TO PONGOLA, PIET RETIEF, ERMELO TURN RIGHT TO LEFT TO R21, TURN RIGHT TO R11, TURN LEFT TO MURRAY STREET, R29 TO BETHAL TURN LEFT TO R29 TRIOCHARD, KINROSE ALEXA LEFT TO R80, TURN RIGHT TO N17, TURN LEFT N3 TURN LEFT TO N12, TURN LEFT TO UNDERSON DROP OFF AND RETURN WITH PASSI THE SAME ROUTE. 12.39 KZPRERC2764102 - JOZINI TO WELKOM FROM JOZINI TAXI RANK TURN LEFT INTO P522 TURN RIGHT INTO N2 STRAIGHT INTO PONGOLA, PIET RETIEF TURN RIGHT TO R23, TURT THEN TURN RIGHT R11, TURN LEFT TO MURRAY STREET R29 TO BETHAL, TRICHARD, KINROSS, ALENDRA, DEVON, SPRING N17 TURN THEN TURN LEFT TO N12 CALTONVILLE, POTCHEFSTROOM TO WELKOM TAXI RANK DROP OFF AND RETURN WITH PASSENGERS USIN ROUTE. 12.40 KZPRERC2764151 - JOZINI TO NDONSA FROM JOZINI TAXI RANK TURN RIGHT INTO P522 TURN RIGHT TO P449 PICK AND DROP AND RETURN USING THE SAME ROUTE PICK AN LEFT TO P443 TO MABUYAKHULU PICK AND DROP AND RETURN ON THE SAME INTO THE SAME INTO P522 TURN LEFT TO P443 STRAIGHT UP TO BHAMBANANA TURN RIGHT TO D1842 PICK AN RETURN ON THE SAME ROUTE. 12.42 KZPRERC2764249 - JOZINI TO EKUKHANYENI FROM JOZINI TAXI RANK TURN RIGHT INTO P522, TURN LEFT INTO P443 STRAIGHT UP TO BHAMBANANA TURN RIGHT TO D1842 PICK AN RETURN ON THE SAME ROUTE. 12.43 KZPRERC2764298 - JOZINI TO EMANYISENI FROM JOZINI TAXI RANK TURN RIGHT INTO P522 TURN LEFT INTO P443 TO D1841 MANYISENI CLINIC AND RETURN WITH THE SAME ROUTE PROM JOZINI TAXI RANK TURN RIGHT INTO P522 TURN LEFT INTO P443 TO D1841 MANYISENI CLINIC AND RETURN WITH THE SAME ROUTE PROM JOZINI TAXI RANK TURN RIGHT INTO P522 STRAIGHT TURN LEFT INTO P443 BHAMBANANI THEN RIGHT INTO D2375 UP TO BHAMBAND PAND RETURN WITH PASSENGERS USING THE SAME ROUTE. 12.44 KZPRERC2764396 - JOZINI TO JOZINI MALL	
LEFT TO R21, TURN RIGHT TO R11, TURN LEFT TO MURRAY STREET, R29 TO BETHAL TURN LEFT TO R29 TRIOCHARD, KINROSE ALEXA LEFT TO R50, TURN RIGHT TO N17, TURN LEFT N3 TURN LEFT TO N12, TURN LEFT TO UNDERSON DROP OFF AND RETURN WITH PASSE THE SAME ROUTE. 12.39 KZPRERC2764102 - JOZINI TO WELKOM FROM JOZINI TAXI RANK TURN LEFT INTO P522 TURN RIGHT INTO N2 STRAIGHT INTO PONGOLA, PIET RETIEF TURN RIGHT TO R23, TURTHEN TURN RIGHT R11, TURN LEFT TO MURRAY STREET R29 TO BETHAL, TRICHARD, KINROSS, ALENDRA, DEVON, SPRING N17 TURN'S THEN TURN LEFT TO N12 CALTONVILLE, POTCHEFSTROOM TO WELKOM TAXI RANK DROP OFF AND RETURN WITH PASSENGERS USIN ROUTE. 12.40 KZPRERC2764151 - JOZINI TO NDONSA FROM JOZINI TAXI RANK TURN RIGHT INTO P522 TURN RIGHT TO P449 PICK AND DROP AND RETURN USING THE SAME ROUTE PICK AN IZPRERC2764200 - JOZINI TO MABUYAKHULU FROM JOZINI TAXI RANK TURN RIGHT INTO P522 TURN LEFT TO P443 TO MABUYAKHULU PICK AND DROP AND RETURN ON THE SAME IS ALEXED TO DEKNOMEN TO THE SAME ROUTE. 12.42 KZPRERC2764249 - JOZINI TO EKUKHANYENI FROM JOZINI TAXI RANK TURN RIGHT INTO P522, TURN LEFT INTO P443 STRAIGHT UP TO BHAMBANANA TURN RIGHT TO D1842 PICK AN RETURN ON THE SAME ROUTE. 12.43 KZPRERC2764298 - JOZINI TO EMANYISENI FROM JOZINI TAXI RANK TURN RIGHT INTO P522 TURN LEFT INTO P443 TO D1841 MANYISENI CLINIC AND RETURN WITH THE SAME ROUTE. 12.44 KZPRERC2764347 - JOZINI TO BHAMBANANI FROM JOZINI TAXI RANK TURN RIGHT INTO P522 STRAIGHT TURN LEFT INTO P443 BHAMBANANI THEN RIGHT INTO D2375 UP TO BHAMIS AND DROP AND RETURN WITH PASSENGERS USING THE SAME ROUTE. 12.45 KZPRERC2764396 - JOZINI TO JOZINI MALL	
FROM JOZINI TAXI RANK TURN LEFT INTO P522 TURN RIGHT INTO N2 STRAIGHT INTO PONGOLA, PIET RETIEF TURN RIGHT TO R23, TURN THEN TURN RIGHT R11, TURN LEFT TO MURRAY STREET R29 TO BETHAL, TRICHARD, KINROSS, ALENDRA, DEVON, SPRING N17 TURN I THEN TURN LEFT TO N12 CALTONVILLE, POTCHEFSTROOM TO WELKOM TAXI RANK DROP OFF AND RETURN WITH PASSENGERS USIN ROUTE. 12.40 KZPRERC2764151 - JOZINI TO NDONSA FROM JOZINI TAXI RANK TURN RIGHT INTO P522 TURN RIGHT TO P449 PICK AND DROP AND RETURN USING THE SAME ROUTE PICK AN KZPRERC2764200 - JOZINI TO MABUYAKHULU FROM JOZINI TAXI RANK TURN RIGHT INTO P522 TURN LEFT TO P443 TO MABUYAKHULU PICK AND DROP AND RETURN ON THE SAME I RETURN ON THE SAME ROUTE. 12.42 KZPRERC2764249 - JOZINI TO EKUKHANYENI FROM JOZINI TAXI RANK TURN RIGHT INTO P522, TURN LEFT INTO P443 STRAIGHT UP TO BHAMBANANA TURN RIGHT TO D1842 PICK AN RETURN ON THE SAME ROUTE. 12.43 KZPRERC2764298 - JOZINI TO EMANYISENI FROM JOZINI TAXI RANK TURN RIGHT INTO P522 TURN LEFT INTO P443 TO D1841 MANYISENI CLINIC AND RETURN WITH THE SAME ROUDROP. 12.44 KZPRERC2764347 - JOZINI TO BHAMBANANI FROM JOZINI TAXI RANK TURN RIGHT INTO P522 STRAIGHT TURN LEFT INTO P443 BHAMBANANI THEN RIGHT INTO D2375 UP TO BHAMBAND DROP AND RETURN WITH PASSENGERS USING THE SAME ROUTE. 12.45 KZPRERC2764396 - JOZINI TO JOZINI MALL	IDRA TURN
THEN TURN RIGHT R11, TURN LEFT TO MURRAY STREET R29 TO BETHAL, TRICHARD, KINROSS, ALENDRA, DEVON, SPRING N17 TÜRN I THEN TURN LEFT TO N12 CALTONVILLE, POTCHEFSTROOM TO WELKOM TAXI RANK DROP OFF AND RETURN WITH PASSENGERS USIN ROUTE. 12.40 KZPRERC2764151 - JOZINI TO NDONSA FROM JOZINI TAXI RANK TURN RIGHT INTO P522 TURN RIGHT TO P449 PICK AND DROP AND RETURN USING THE SAME ROUTE PICK AN KZPRERC2764200 - JOZINI TO MABUYAKHULU FROM JOZINI TAXI RANK TURN RIGHT INTO P522 TURN LEFT TO P443 TO MABUYAKHULU PICK AND DROP AND RETURN ON THE SAME I KZPRERC2764249 - JOZINI TO EKUKHANYENI FROM JOZINI TAXI RANK TURN RIGHT INTO P522, TURN LEFT INTO P443 STRAIGHT UP TO BHAMBANANA TURN RIGHT TO D1842 PICK AN RETURN ON THE SAME ROUTE. 12.43 KZPRERC2764298 - JOZINI TO EMANYISENI FROM JOZINI TAXI RANK TURN RIGHT INTO P522 TURN LEFT INTO P443 TO D1841 MANYISENI CLINIC AND RETURN WITH THE SAME ROUDROP. 12.44 KZPRERC2764347 - JOZINI TO BHAMBANANI FROM JOZINI TAXI RANK TURN RIGHT INTO P522 STRAIGHT TURN LEFT INTO P443 BHAMBANANI THEN RIGHT INTO D2375 UP TO BHAMBAND DROP AND RETURN WITH PASSENGERS USING THE SAME ROUTE. 12.45 KZPRERC2764396 - JOZINI TO JOZINI MALL	
FROM JOZINI TAXI RANK TURN RIGHT INTO P522 TURN RIGHT TO P449 PICK AND DROP AND RETURN USING THE SAME ROUTE PICK AN 12.41 KZPRERC2764200 - JOZINI TO MABUYAKHULU FROM JOZINI TAXI RANK TURN RIGHT INTO P522 TURN LEFT TO P443 TO MABUYAKHULU PICK AND DROP AND RETURN ON THE SAME I 12.42 KZPRERC2764249 - JOZINI TO EKUKHANYENI FROM JOZINI TAXI RANK TURN RIGHT INTO P522, TURN LEFT INTO P443 STRAIGHT UP TO BHAMBANANA TURN RIGHT TO D1842 PICK AN RETURN ON THE SAME ROUTE. 12.43 KZPRERC2764298 - JOZINI TO EMANYISENI FROM JOZINI TAXI RANK TURN RIGHT INTO P522 TURN LEFT INTO P443 TO D1841 MANYISENI CLINIC AND RETURN WITH THE SAME ROUDED. 12.44 KZPRERC2764347 - JOZINI TO BHAMBANANI FROM JOZINI TAXI RANK TURN RIGHT INTO P522 STRAIGHT TURN LEFT INTO P443 BHAMBANANI THEN RIGHT INTO D2375 UP TO BHAMBAND DROP AND RETURN WITH PASSENGERS USING THE SAME ROUTE. 12.45 KZPRERC2764396 - JOZINI TO JOZINI MALL	EFT TO N3
12.41 KZPRERC2764200 - JOZINI TO MABUYAKHULU FROM JOZINI TAXI RANK TURN RIGHT INTO P522 TURN LEFT TO P443 TO MABUYAKHULU PICK AND DROP AND RETURN ON THE SAME I 12.42 KZPRERC2764249 - JOZINI TO EKUKHANYENI FROM JOZINI TAXI RANK TURN RIGHT INTO P522, TURN LEFT INTO P443 STRAIGHT UP TO BHAMBANANA TURN RIGHT TO D1842 PICK AI RETURN ON THE SAME ROUTE. 12.43 KZPRERC2764298 - JOZINI TO EMANYISENI FROM JOZINI TAXI RANK TURN RIGHT INTO P522 TURN LEFT INTO P443 TO D1841 MANYISENI CLINIC AND RETURN WITH THE SAME ROI DROP. 12.44 KZPRERC2764347 - JOZINI TO BHAMBANANI FROM JOZINI TAXI RANK TURN RIGHT INTO P522 STRAIGHT TURN LEFT INTO P443 BHAMBANANI THEN RIGHT INTO D2375 UP TO BHAMBAND DROP AND RETURN WITH PASSENGERS USING THE SAME ROUTE. 12.45 KZPRERC2764396 - JOZINI TO JOZINI MALL	
FROM JOZINI TAXI RANK TURN RIGHT INTO P522 TURN LEFT TO P443 TO MABUYAKHULU PICK AND DROP AND RETURN ON THE SAME I 12.42 KZPRERC2764249 - JOZINI TO EKUKHANYENI FROM JOZINI TAXI RANK TURN RIGHT INTO P522, TURN LEFT INTO P443 STRAIGHT UP TO BHAMBANANA TURN RIGHT TO D1842 PICK AI RETURN ON THE SAME ROUTE. 12.43 KZPRERC2764298 - JOZINI TO EMANYISENI FROM JOZINI TAXI RANK TURN RIGHT INTO P522 TURN LEFT INTO P443 TO D1841 MANYISENI CLINIC AND RETURN WITH THE SAME ROI DROP. 12.44 KZPRERC2764347 - JOZINI TO BHAMBANANI FROM JOZINI TAXI RANK TURN RIGHT INTO P522 STRAIGHT TURN LEFT INTO P443 BHAMBANANI THEN RIGHT INTO D2375 UP TO BHAMBAND DROP AND RETURN WITH PASSENGERS USING THE SAME ROUTE. 12.45 KZPRERC2764396 - JOZINI TO JOZINI MALL	DROP.
12.42 KZPRERC2764249 - JOZINI TO EKUKHANYENI FROM JOZINI TAXI RANK TURN RIGHT INTO P522, TURN LEFT INTO P443 STRAIGHT UP TO BHAMBANANA TURN RIGHT TO D1842 PICK AI RETURN ON THE SAME ROUTE. 12.43 KZPRERC2764298 - JOZINI TO EMANYISENI FROM JOZINI TAXI RANK TURN RIGHT INTO P522 TURN LEFT INTO P443 TO D1841 MANYISENI CLINIC AND RETURN WITH THE SAME ROI DROP. 12.44 KZPRERC2764347 - JOZINI TO BHAMBANANI FROM JOZINI TAXI RANK TURN RIGHT INTO P522 STRAIGHT TURN LEFT INTO P443 BHAMBANANI THEN RIGHT INTO D2375 UP TO BHAMBAND DROP AND RETURN WITH PASSENGERS USING THE SAME ROUTE. 12.45 KZPRERC2764396 - JOZINI TO JOZINI MALL	
FROM JOZINI TAXI RANK TURN RIGHT INTO P522, TURN LEFT INTO P443 STRAIGHT UP TO BHAMBANANA TURN RIGHT TO D1842 PICK AIR RETURN ON THE SAME ROUTE. 12.43 KZPRERC2764298 - JOZINI TO EMANYISENI FROM JOZINI TAXI RANK TURN RIGHT INTO P522 TURN LEFT INTO P443 TO D1841 MANYISENI CLINIC AND RETURN WITH THE SAME ROUDROP. 12.44 KZPRERC2764347 - JOZINI TO BHAMBANANI FROM JOZINI TAXI RANK TURN RIGHT INTO P522 STRAIGHT TURN LEFT INTO P443 BHAMBANANI THEN RIGHT INTO D2375 UP TO BHAMBAND DROP AND RETURN WITH PASSENGERS USING THE SAME ROUTE. 12.45 KZPRERC2764396 - JOZINI TO JOZINI MALL	OUTE.
RETURN ON THE SAME ROUTE. 12.43 KZPRERC2764298 - JOZINI TO EMANYISENI FROM JOZINI TAXI RANK TURN RIGHT INTO P522 TURN LEFT INTO P443 TO D1841 MANYISENI CLINIC AND RETURN WITH THE SAME ROIDROP. 12.44 KZPRERC2764347 - JOZINI TO BHAMBANANI FROM JOZINI TAXI RANK TURN RIGHT INTO P522 STRAIGHT TURN LEFT INTO P443 BHAMBANANI THEN RIGHT INTO D2375 UP TO BHAMBAND DROP AND RETURN WITH PASSENGERS USING THE SAME ROUTE. 12.45 KZPRERC2764396 - JOZINI TO JOZINI MALL	
FROM JOZINI TAXI RANK TURN RIGHT INTO P522 TURN LEFT INTO P443 TO D1841 MANYISENI CLINIC AND RETURN WITH THE SAME ROLDROP. 12.44 KZPRERC2764347 - JOZINI TO BHAMBANANI FROM JOZINI TAXI RANK TURN RIGHT INTO P522 STRAIGHT TURN LEFT INTO P443 BHAMBANANI THEN RIGHT INTO D2375 UP TO BHAMBAND DROP AND RETURN WITH PASSENGERS USING THE SAME ROUTE. 12.45 KZPRERC2764396 - JOZINI TO JOZINI MALL	D DROP AND
DROP. 12.44 KZPRERC2764347 - JOZINI TO BHAMBANANI FROM JOZINI TAXI RANK TURN RIGHT INTO P522 STRAIGHT TURN LEFT INTO P443 BHAMBANANI THEN RIGHT INTO D2375 UP TO BHAMBAND DROP AND RETURN WITH PASSENGERS USING THE SAME ROUTE. 12.45 KZPRERC2764396 - JOZINI TO JOZINI MALL	
FROM JOZINI TAXI RANK TURN RIGHT INTO P522 STRAIGHT TURN LEFT INTO P443 BHAMBANANI THEN RIGHT INTO D2375 UP TO BHAMI AND DROP AND RETURN WITH PASSENGERS USING THE SAME ROUTE. 12.45 KZPRERC2764396 - JOZINI TO JOZINI MALL	TE PICK AND
AND DROP AND RETURN WITH PASSENGERS USING THE SAME ROUTE. 12.45 KZPRERC2764396 - JOZINI TO JOZINI MALL	
	ANANI PICK
EDOM JOZINI TAVI DANIK TUDNI DIGUT INTO DE22 TUEN TUDNI DIGUT ON THE T. ILINICTION STRAIGHT UD TO JOZINI MALI. TAVI DANIK DIG	
AND RETURN USING THE SAME ROUTE.	
12.46 KZPRERC2764445 - JOZINI TO MBOZA	AND DROP
FROM JOZINI TAXI RANK TURN RIGHT INTO P522 TURN RIGHT INTO JOZINI MALL ROAD PASS MALL, TURN LEFT INTO P1834 STRAIGHT F FARM GO STRAIGHT UP TO MBOZA PICK AND DROP AND RETURN USING THE SAME ROUTE.	AND DROP
12.47 KZPRERC2764494 - JOZINI TO MSIYANE	-
FROM JOZINI TAXI RANK TURN RIGHT INTO P522 STRAIGHT THEN TURN LEFT INTO D850 UP TO MSIYANE PICK AND DROP AND RETURN PASSENGERS USING THE SAME ROUTE.	-



LGKZNG12-2019-JUN

REGION: ALL

1)	Application Number: APP0082725	2)	Gazette Number: LGKZNG12-2019-JUN		
3)	Applicant: M DUZE	4)	Applicant Address:		
	ID NO. 6812065615082 Association: MASIBAMBISANE TAXI OWNERS ASSOCIATION		PO BOX 54 MKHUZE		
			KWAZULU NATAL		
			3965		
5)	Existing Licence Holder: NOT APPLICABLE	6)	Existing Licence Holder Address:		
	ID NO. NOT APPLICABLE		NOT APPLICABLE		
7)	Type of application: ADD AUTHORISATIONS/ROUTES	8)	Operating Licence Number: LGKZN0603000085		
9)	Vehicle Type: MINIBUS	10)	1 X 15 (SEATED) + 0 (STANDING)		
11)	Region: UMKHANYAKUDE				
12.1	KZPRERC2762240 - JOZINI TO MBAZWANA				
	FROM JOZINI TAXI RANK TO MBAZWANA TURN RIGHT INTO P444, TURN RIGSAME ROUTE.	GHT INTO	D P444 TO MBAZWANA AND RETURN, PICK AND DROP USING THE		
12.2	KZPRERC2762289 - JOZINI TO MSELENI				
	FROM JOZINI TAXI RANK TO MSELENI TURN RIGHT INTO P444 TO MSELEN ROUTE.	I D1885 P	ICK AND DROP AND RETURN, PICK AND DROP USING THE SAME		
12.3	KZPRERC2762338 - JOZINI TO KWAJOBE				
	FROM JOZINI TAXI RANK TO KWAJOBE TURN RIGHT INTO P444 TURN RIGH	IT INTO E	820 TO KWAJOBE PICK AND DROP AND RETURN BACK AND DROP		
12.4	OFF USING THE SAME ROUTE. KZPRERC2762387 - JOZINI TO GUJINI				
12.4	FROM JOZINI TAXI RANK TO GUJINI TURN RIGHT INTO A1138 GUJINI PICK A		D AND DETUDN LICING THE SAME DOLLTE		
12.5	KZPRERC2762436 - JOZINI TO MHLEKAZI	AND DRO	P AND RETURN USING THE SAME ROUTE.		
12.0	FROM JOZINI TAXI RANK TO MHLEKAZI MKUZE P-2-8 TURN LEFT INTO D188	97 TO ML	II EKAZI AND DETLIDN ON THE SAME DOLITE DICK AND DDOD		
12.6	KZPRERC2762485 - JOZINI TO VELAKUKHANYA	57 TO WII	LELVAZI AND HETOTIN ON THE GAME HOUTE FIGHT AND BHOT.		
	FROM JOZINI TAXI RANK TO VELAKUKHANYA MKUZE N2 TURN LEFT INTO D464 TURN LEFT INTO D464 TURN RIGHT INTO P2-8 TURN LEFT INTO A1160				
	TURN RIGHT INTO A1153 TO VELAKUKHANYA AND RETURN PICK AND DROP ON THE SAME ROUTE.				
12.7	KZPRERC2762534 - JOZINI TO TSHANENI				
	FROM JOZINI TAXI RANK TO TSHANENI P2-8 TURN RIGHT INTO P236 TURN LEFT INTO D1823 TO MAVELA PICK AND DROP AND RETURN USING THE SAME ROUTE.				
12.8	KZPRERC2762583 - JOZINI TO MAVELA				
	FROM JOZINI TAXI RANK TO MAVELA STORE P2-8 TURN RIGHT INTO P236 DROP ON THE SAME ROUTE.	TURN LE	FT INTO K1823 TO MAVELA PICK AND DROP AND RETURN PICK AND		
12.9	KZPRERC2762632 - JOZINI TO PONGOLA				
	FROM JOZINI TAXI RANK TO PONGOLA TURN LEFT FROM TAXI RANK STRARETURN USING THE SAME ROUTE.	AIGHT AN	D TURN RIGHT INTO N2 TO PONGOLA TOWN PICK AND DROP AND		
12.10	KZPRERC2762681 - JOZINI TO KWASIKHEMELELE				
	FROM JOZINI TAXI RANK TO KWASIKHEMELELE JOZINI N2 TURN RIGHT P5: KWASIKHEMELELE PICK AND DROP AND RETURN USING THE SAME ROUT		RIGHT INTO P449 LEFT D9 TURN D1834 AND GO STRAIGHT TO		
12.11	KZPRERC2762730 - JOZINI TO EKUHLEHLENI				
	FROM JOZINI TAXI RANK TO EKUHLEHLENI JOZINI N2 TURN RIGHT P522 BH CLINIC PICK AND DROP AND RETURN USING THE SAME ROUTE.	HAMBAN	ANA TURN LEFT P443 TO D1841 TURN LEFT TO D1911 EKUHLEHLENI		
12.12	KZPRERC2762779 - JOZINI TO MANYISENI				
	FROM JOZINI TAXI RANK TO MANYISENI CLINIC JOZINI N2 TURN RIGHT AT BHAMBANANA TURN LEFT INTO P443 TO D1841 TO MANYISENI CLINIC PICK AND DROP AND RETURN USING THE SAME ROUTE.				
12.13	KZPRERC2762828 - JOZINI TO INGWAVUMA				
	FROM JOZINI TAXI RANK TO INGWAVUMA JOZINI N2 TURN RIGHT INTO P52 AND RETURN USING THE SAME ROUTE.	22 BHAME	BANANA TURN LEFT INTO P443 TO INGWAVUMA PICK AND DROP		
	JOZINI TO INGWAVUMA (ALTERNATIVE)				
	FROM JOZINI TAXI RANK TURN RIGHT INTO P522 TURN RIGHT INTO P522 TURN LEFT INTO D850 TURN LEFT INTO D1837 TO INGWAVUMA PICK AND DROP AND RETURN USING THE SAME ROUTE.				
12.14	KZPRERC2762877 - JOZINI TO NDUMO				
	FROM JOZINI TAXI RANK TURN RIGHT INTO P522 BHAMBANANA TURN RIGHT INTO P443 TURN LEFT INTO P435 UP TO NDUMO PICK AND DROP AND RETURN WITH PASSENGERS ON THE SAME ROUTE.				
12.15	KZPRERC2762926 - JOZINI TO HLUHLUWE				
	FROM JOZINI TAXI RANK TURN LEFT SRAIGHT WITH JOZINI ROAD AND ON N2 TURN LEFT STRAIGHT TO HLUHLUWE TAXI RANK AND RETURN WITH PASSENGERS USING THE SAME ROUTE.				
	!				



LGKZNG12-2019-JUN

REGION: ALL

12.16	KZPRERC2762975 - JOZINI TO MTUBATUBA
	FROM JOZINI TO MTUBATUBA TAXI RANK USING EAGLE TURN LEFT ON N2 TURN LEFT INTO R102 TO MTUBATUBA AND RETURN WITH PASSENGER USING THE SAME ROUTE.
12.17	KZPRERC2763024 - JOZINI TO EMPANGENI
	FROM JOZINI TAXI RANK TURN LEFT INTO P522 TURN LEFT INTO N2 STRAIGHT PASS HLUHLUWE, MTUBATUBA STRAIGHT THEN TURN RIGHT INTO P475 STRAIGHT AND TURN LEFT INTO MAIN ROAD THEN TURN RIGHT INTO TANNER ROAD UP TO B-RANK TAXI RANK AND RETURN WITH PASSENGERS USING THE SAME ROUTE.
12.18	KZPRERC2763073 - JOZINI TO MKHUZE
	FROM JOZINI TAXI RANK LEFT INTO N2 TAKE LEFT INTO KINGFISH LEFT INTO KLEBE UP TO MKHUZE TAXI RANK AND RETURN WITH PASSENGERS USING THE SAME ROUTE.
12.19	KZPRERC2763122 - JOZINI TO KWANGWANASE
	FROM JOZINI TAXI RANK TURN RIGHT INTO P522 IN T-JUCTION TURN RIGHT INTO P443 STRAIGHT TO KWANGWANASE TAXI RANK AND RETURN WITH PASSENGERS USING THE SAME ROUTE.
12.20	KZPRERC2763171 - JOZINI TO CALTONVILLE
	FROM JOZINI TAXI RANK TURN LEFT INTO P522, TURN RIGHT INTO N2 STRAIGHT PASS PONGOLA STRAIGHT PASS PIET RITIEF PASS ERMELO JOIN N17 TURN RIGHT INTO N3 STRAIGHT, TURN LEFT INTO R29 STRAIGHT PASS KLERSDORP THEN TURN RIGHT INTO R23 UP TO CARLTONVILLE AND RETURN WITH PASSENGERS USING THE SAME ROUTE.
12.21	KZPRERC2763220 - JOZINI TO JOHANNESBURG
	FROM JOZINI TAXI RANK TURN LEFT INTO P522 TURN RIGHT INTO N2 STRAIGHT INTO PONGOLA, PIET RETIEF TURN RIGHT TO R23, TURN LEFT TO MURRAY STREET R29 TO BETHAL, TRICHARD, KINROSE DEVON SPRINGS, TURN RIGHT R51, PAUL KRUGER HOOFWEG, TURN LEFT TO VOORTREKKER TO BENONI RANK, TURN LEFT TO R21 TO BOKSBURG TURN RIGHT TO R29, OR ERMELO JOIN N17 STRAIGHT THEN TURN RIGHT INTO N3 STRAIGHT, TURN RIGHT INTO M2, TURN LEFT INTO RISSIK AND THEN TURN RIGHT DEVILLIERS TO PARK CITY AND RETURN OR TURN TO JOE SLOVO TURN LEFT TO WOLMARANE TURN LEFT HARRISSON TURN LEFT DEVILLIERS TO PARK CITY AND RETURN WITH PASSENGERS.
	JOZINI TO JOHANNESBURG (ALTERNATIVE)
	FROM JOZINI TAXI RANK TURN LEFT INTO P522 TURN RIGHT INTO N2 STRAIGHT INTO PONGOLA, PIET RETIEF TURN RIGHT TO R23, TURN LEFT R21 THEN TURN RIGHT R11, TURN LEFT TO MURRAY STREET R29 TO BETHAL, TRICHARD, KINROSE ALENDRA AND SPRINGS N17 TURN RIGHT VYFDELAAN R29, TURN RIGHT R51PAUL KRUGER HOOFWEG TURN LEFT TO BENONI R29 TURN LEFT TO VOORTREKKER STRAIGHT TO BENONI TAXI RANK TURN TO PIANTATION STREET M2, TURN LEFT TO RISSIK TURN RIGHT DEVILLIES TO PARK CITY IN JOHANNESBURG OR TURN LEFT JOE SLOVO, TURN LEFT TO WOLMARNE AND TURN LEFT HARRISSION TO DE VILLIES TO PARK CITY IN JOHANNESBURG AND RETURN WITH PASSENGERS USING THE SAME ROUTES.
12.22	KZPRERC2763269 - JOZINI TO ULUNDI
	FROM JOZINI TAXI RANK TURN LEFT INTO P522 TURN LEFT INTO N2 THEN TURN RIGHT INTO R618, TURN RIGHT INTO R66 STRAIGHT AND TURN RIGHT AGAIN IN PRINCESS MAGOGO UP TO ULUNDI TAXI RANK DROP OFF AND RETURN WITH PASSENGERS USING THE SAME ROUTE.
12.23	KZPRERC2763318 - JOZINI TO NONGOMA
	FROM JOZINI TAXI RANK TURN LEFT INTO P522, TURN LEFT ON N2 THEN TURN RIGHT INTO R618, TURN RIGHT INTO R66 UP TO NONGOMA TAXI RANK DROP OFF AND RETURN WITH PASSENGERS USING THE SAME ROUTE.
12.24	KZPRERC2763367 - JOZINI TO HLABISA
	FROM JOZINI TAXI RANK TURN LEFT INTO P522, TURN LEFT INTO N2 THEN TURN RIGHT INTO P450 UP TO HLABISA TAXI RANK DROP OFF AND RETURN WITH PASSENGERS USING THE SAME ROUTE.
12.25	KZPRERC2763416 - JOZINI TO GOLELA
	FROM JOZINI TAXI RANK TURN LEFT INTO P522, TURN RIGHT INTO N2 AND TURN RIGHT INTO NO NAME ROAD GRAVELL ROAD UP TO GOLELA AND RETURN USING THE SAME ROUTE.
12.26	KZPRERC2763465 - JOZINI TO STANGER
	FROM JOZINI TAXI RANK TURN LEFT INTO P522, TURN RIGHT INTO N2 STRAIGHT THEN TURN LEFT INTO NO NAME ROAD AND TURN LEFT INTO STANGER UP TO STANGER TAXI RANK AND RETURN WITH PASSENGERS USING THE SAME ROUTE.
12.27	KZPRERC2763514 - JOZINI TO MABIBI
	FROM JOZINI TAXI RANK TURN RIGHT INTO P532, TURN RIGHT INTO P449 AND TURN LEFT INTO D9, TURN RIGHT INTO 1850 UP TO MABIBI AND RETURN USING THE SAME ROUTE.
12.28	KZPRERC2763563 - JOZINI TO EBUHLENI
	FROM JOZINI TAXI RANK TURN LEFT INTO P522 TURN LEFT INTO N2 THEN TURN LEFT INTO R618, TURN LEFT INTO D180, TURN RIGHT INTO D240, TURN RIGHT D1812 PICK AND DROP UP TO EBUHLENI AND RETURN USING THE SAME ROUTE.
12.29	KZPRERC2763612 - JOZINI TO MASHAVANE
	FROM JOZINI TAXI RANK TURN RIGHT INTO P522 GO STRAIGHT UP TO T-JUNCTION THEN TURN LEFT INTO P443, TURN RIGHT INTO P1842 UP TO MASHAVANA PICK AND DROP AND RETURN WITH PASSENGERS USING THE SAME ROUTE.
12.30	KZPRERC2763661 - JOZINI TO MANGQUNGUBEZANA
	FROM JOZINI TAXI RANK TURN LEFT INTO P522, TURN LEFT INTO N2 THEN TURN LEFT INTO KING FISH, TURN RIGHT INTO P2/8 AND THEN TURN LEFT INTO D1887 UP TO MANGQUNGUBEZANA PICK AND DROP AND RETURN USING THE SAME ROUTE WITH PASSENGERS.
12.31	KZPRERC2763710 - JOZINI TO BIVA KLEBE
	FROM JOZINI TAXI RANK TURN RIGHT INTO P522, TURN RIGHT INTO P449 THEN TURN LEFT INTO D9, TURN RIGHT INTO D21 AND GO STRAIGHT UP TO BIZA PICK AND DROP AND RETURN USING THE SAME ROUTE.
12.32	KZPRERC2763759 - JOZINI TO MANABA
	FROM JOZINI TAXI RANK TURN RIGHT INTO P522 TURN RIGHT INTO P449 THEN TURN LEFT INTO D9, TURN RIGHT INTO D1850 TURN RIGHT INTO D1850



LGKZNG12-2019-JUN REGION: ALL

12.33	KZPRERC2763808 - JOZINI TO MKHONJENI			
	FROM JOZINI TAXI RANK TURN RIGHT INTO P522, TURN RIGHT INTO P449 THEN TURN LEFT INTO D9 STRAIGHT UP TO MKHONJANENI PICK AND DROP			
	AND RETURN BACK WITH PASSENGERS.			
12.34	KZPRERC2763857 - JOZINI TO GERMISTON			
	FROM JOZINI TAXI RANK TURN LEFT INTO P522 TURN RIGHT INTO N2 PASS PONGOLA, PIET RETIEF, ERMELO JOIN N17 TURN RIGHT INTO R29 PASS BETHAL TRICHARD, KINROSS, LEANDRA JOIN R51 PAUL KRUGER HOUFWEG, TURN LEFT INTO R21 VOORTREKKER PASS BENONI TURN LEFT INTO R21 UP TO GERMISTONE TAXI RANK AND RETURN USING THE SAME ROUTE WITH PASSENGERS.			
12.35	KZPRERC2763906 - JOZINI TO NQUTSHINI			
	FROM JOZINI TAXI RANK TURN LEFT INTO P522, TURN RIGHT INTO N2 TURN LEFT INTO ZULUNYANA THEN LEFT INTO R22, TURN RIGHT INTO D675 UP TO NQUTSHINI PICK AND DROP AND RETURN USING THE SAME ROUTE.			
12.36	KZPRERC2763955 - JOZINI TO VRYHEID			
	FROM JOZINI TAXI RANK TURN LEFT INTO P522, TURN RIGHT INTO N2, TURN LEFT INTO R69, TURN LEFT INTO R66 THEN TURN RIGHT AT TOTAL GARAGE UP TO VRYHEID TAXI RANK DROP OFF AND RETURN BACK WITH PASSENGERS USING THE SAME ROUTE.			
12.37	KZPRERC2764004 - JOZINI TO DURBAN			
	FROM JOZINI TAXI RANK TURN LEFT INTO P522, TURN LEFT INTO N2 PASS MKHUZE, HLUHLUWE, MTUBATUBA, RICHARDS BAY TURN RIGHT TO EMPANGENI, MTHUNZINI, GINGINDLOVU, STANGER, UMHLALI, SHAKASKRAAL, TONGAAT, VERULAM, MOUNT EDGECOMBE, AVOCA TO DURBAN AND RETURN WITH PASSENGERS USING THE SAME ROUTE.			
12.38	KZPRERC2764053 - JOZINI TO KLERKDORP			
	FROM JOZINI TAXI RANK TURN LEFT INTO P522, TURN RIGHT INTO N2 STRAIGHT TO PONGOLA, PIET RETIEF, ERMELO TURN RIGHT TO R23, TURN LEFT TO R21, TURN RIGHT TO R11, TURN LEFT TO MURRAY STREET, R29 TO BETHAL TURN LEFT TO R29 TRIOCHARD, KINROSE ALEXANDRA TURN LEFT TO R50, TURN RIGHT TO N17, TURN LEFT N3 TURN LEFT TO N12, TURN LEFT TO UNDERSON DROP OFF AND RETURN WITH PASSENGERS USING THE SAME ROUTE.			
12.39	KZPRERC2764102 - JOZINI TO WELKOM			
	FROM JOZINI TAXI RANK TURN LEFT INTO P522 TURN RIGHT INTO N2 STRAIGHT INTO PONGOLA, PIET RETIEF TURN RIGHT TO R23, TURN LEFT R21 THEN TURN RIGHT R11, TURN LEFT TO MURRAY STREET R29 TO BETHAL, TRICHARD, KINROSS, ALENDRA, DEVON, SPRING N17 TURN LEFT TO N3 THEN TURN LEFT TO N12 CALTONVILLE, POTCHEFSTROOM TO WELKOM TAXI RANK DROP OFF AND RETURN WITH PASSENGERS USING THE SAME ROUTE.			
12.40	KZPRERC2764151 - JOZINI TO NDONSA			
	FROM JOZINI TAXI RANK TURN RIGHT INTO P522 TURN RIGHT TO P449 PICK AND DROP AND RETURN USING THE SAME ROUTE PICK AND DROP.			
12.41	KZPRERC2764200 - JOZINI TO MABUYAKHULU			
	FROM JOZINI TAXI RANK TURN RIGHT INTO P522 TURN LEFT TO P443 TO MABUYAKHULU PICK AND DROP AND RETURN ON THE SAME ROUTE.			
12.42	KZPRERC2764249 - JOZINI TO EKUKHANYENI			
	FROM JOZINI TAXI RANK TURN RIGHT INTO P522, TURN LEFT INTO P443 STRAIGHT UP TO BHAMBANANA TURN RIGHT TO D1842 PICK AND DROP AND RETURN ON THE SAME ROUTE.			
12.43	KZPRERC2764298 - JOZINI TO EMANYISENI			
	FROM JOZINI TAXI RANK TURN RIGHT INTO P522 TURN LEFT INTO P443 TO D1841 MANYISENI CLINIC AND RETURN WITH THE SAME ROUTE PICK AND DROP.			
12.44	KZPRERC2764347 - JOZINI TO BHAMBANANI			
	FROM JOZINI TAXI RANK TURN RIGHT INTO P522 STRAIGHT TURN LEFT INTO P443 BHAMBANANI THEN RIGHT INTO D2375 UP TO BHAMBANANI PICK AND DROP AND RETURN WITH PASSENGERS USING THE SAME ROUTE.			
12.45	KZPRERC2764396 - JOZINI TO JOZINI MALL			
	FROM JOZINI TAXI RANK TURN RIGHT INTO P522 THEN TURN RIGHT ON THE T-JUNCTION STRAIGHT UP TO JOZINI MALL TAXI RANK PICK AND DROP AND RETURN USING THE SAME ROUTE.			
12.46	KZPRERC2764445 - JOZINI TO MBOZA			
	FROM JOZINI TAXI RANK TURN RIGHT INTO P522 TURN RIGHT INTO JOZINI MALL ROAD PASS MALL, TURN LEFT INTO P1834 STRAIGHT PASS MJINDI FARM GO STRAIGHT UP TO MBOZA PICK AND DROP AND RETURN USING THE SAME ROUTE.			
12.47	KZPRERC2764494 - JOZINI TO MSIYANE			
	FROM JOZINI TAXI RANK TURN RIGHT INTO P522 STRAIGHT THEN TURN LEFT INTO D850 UP TO MSIYANE PICK AND DROP AND RETURN WITH PASSENGERS USING THE SAME ROUTE.			



LGKZNG12-2019-JUN REGION: ALL

1)	Application Number: APP0082729	2)	Gazette Number: LGKZNG12-2019-JUN	
3)	Applicant: DB QWABE	4)	Applicant Address:	
	ID NO. 5607115735083 Association: MASIBAMBISANE TAXI OWNERS ASSOCIATION		PO BOX 244 MKUZE]	
			KWAZULU-NATAL	
-	Existing Licence Holder: NOT APPLICABLE	۵۱	3965 Existing Licence Holder Address:	
5)	ID NO. NOT APPLICABLE	6)	NOT APPLICABLE	
7)	Type of application: ADD AUTHORISATIONS/ROUTES	8)	Operating Licence Number: LGKZN0603000243	
9)	Vehicle Type: MINIBUS	10)	1 X 15 (SEATED) + 0 (STANDING)	
11)	Region: UMKHANYAKUDE			
12.1	KZPRERC2762240 - JOZINI TO MBAZWANA			
	FROM JOZINI TAXI RANK TO MBAZWANA TURN RIGHT INTO P444, TURN RIGI SAME ROUTE.	HT INTO	P444 TO MBAZWANA AND RETURN, PICK AND DROP USING THE	
12.2	KZPRERC2762289 - JOZINI TO MSELENI			
	FROM JOZINI TAXI RANK TO MSELENI TURN RIGHT INTO P444 TO MSELENI I ROUTE.	D1885 P	CK AND DROP AND RETURN, PICK AND DROP USING THE SAME	
12.3	KZPRERC2762338 - JOZINI TO KWAJOBE			
	FROM JOZINI TAXI RANK TO KWAJOBE TURN RIGHT INTO P444 TURN RIGHT OFF USING THE SAME ROUTE.	INTO D	320 TO KWAJOBE PICK AND DROP AND RETURN BACK AND DROP	
12.4	KZPRERC2762387 - JOZINI TO GUJINI			
	FROM JOZINI TAXI RANK TO GUJINI TURN RIGHT INTO A1138 GUJINI PICK AN	ND DRO	P AND RETURN USING THE SAME ROUTE.	
12.5	KZPRERC2762436 - JOZINI TO MHLEKAZI			
	FROM JOZINI TAXI RANK TO MHLEKAZI MKUZE P-2-8 TURN LEFT INTO D1887	TO MH	LEKAZI AND RETURN ON THE SAME ROUTE PICK AND DROP.	
12.6	KZPRERC2762485 - JOZINI TO VELAKUKHANYA			
	FROM JOZINI TAXI RANK TO VELAKUKHANYA MKUZE N2 TURN LEFT INTO D464 TURN LEFT INTO D464 TURN RIGHT INTO P2-8 TURN LEFT INTO A1160 TURN RIGHT INTO A1153 TO VELAKUKHANYA AND RETURN PICK AND DROP ON THE SAME ROUTE.			
12.7	KZPRERC2762534 - JOZINI TO TSHANENI			
	FROM JOZINI TAXI RANK TO TSHANENI P2-8 TURN RIGHT INTO P236 TURN LEFT INTO D1823 TO MAVELA PICK AND DROP AND RETURN USING THE SAME ROUTE.			
12.8	KZPRERC2762583 - JOZINI TO MAVELA			
	FROM JOZINI TAXI RANK TO MAVELA STORE P2-8 TURN RIGHT INTO P236 TUROP ON THE SAME ROUTE.	JRN LEF	T INTO K1823 TO MAVELA PICK AND DROP AND RETURN PICK AND	
12.9	KZPRERC2762632 - JOZINI TO PONGOLA			
	FROM JOZINI TAXI RANK TO PONGOLA TURN LEFT FROM TAXI RANK STRAK RETURN USING THE SAME ROUTE.	GHT ANI	TURN RIGHT INTO N2 TO PONGOLA TOWN PICK AND DROP AND	
12.10	KZPRERC2762681 - JOZINI TO KWASIKHEMELELE			
	FROM JOZINI TAXI RANK TO KWASIKHEMELELE JOZINI N2 TURN RIGHT P522 KWASIKHEMELELE PICK AND DROP AND RETURN USING THE SAME ROUTE		RIGHT INTO P449 LEFT D9 TURN D1834 AND GO STRAIGHT TO	
12.11	KZPRERC2762730 - JOZINI TO EKUHLEHLENI			
	FROM JOZINI TAXI RANK TO EKUHLEHLENI JOZINI N2 TURN RIGHT P522 BHA CLINIC PICK AND DROP AND RETURN USING THE SAME ROUTE.	AMBANA	NA TURN LEFT P443 TO D1841 TURN LEFT TO D1911 EKUHLEHLENI	
12.12	KZPRERC2762779 - JOZINI TO MANYISENI			
	FROM JOZINI TAXI RANK TO MANYISENI CLINIC JOZINI N2 TURN RIGHT AT BHAMBANANA TURN LEFT INTO P443 TO D1841 TO MANYISENI CLINIC PICK AND DROP AND RETURN USING THE SAME ROUTE.			
12.13				
	FROM JOZINI TAXI RANK TO INGWAVUMA JOZINI N2 TURN RIGHT INTO P522 BHAMBANANA TURN LEFT INTO P443 TO INGWAVUMA PICK AND DRIAND RETURN USING THE SAME ROUTE.			
	JOZINI TO INGWAVUMA (ALTERNATIVE)			
	DROP AND RETURN USING THE SAME ROUTE.	FROM JOZINI TAXI RANK TURN RIGHT INTO P522 TURN RIGHT INTO P522 TURN LEFT INTO D850 TURN LEFT INTO D1837 TO INGWAVUMA PICK AND DROP AND RETURN USING THE SAME ROUTE.		
12.14	KZPRERC2762877 - JOZINI TO NDUMO			
	FROM JOZINI TAXI RANK TURN RIGHT INTO P522 BHAMBANANA TURN RIGHT INTO P443 TURN LEFT INTO P435 UP TO NDUMO PICK AND DROP AND RETURN WITH PASSENGERS ON THE SAME ROUTE.			
12.15	KZPRERC2762926 - JOZINI TO HLUHLUWE			
	FROM JOZINI TAXI RANK TURN LEFT SRAIGHT WITH JOZINI ROAD AND ON N2 TURN LEFT STRAIGHT TO HLUHLUWE TAXI RANK AND RETURN WITH PASSENGERS USING THE SAME ROUTE.			



LGKZNG12-2019-JUN

REGION: ALL

USING THE SAME ROUTE. 12.17 (APPERC2783024 - JOZINI TO EMPANGEN) FROM JOZINI TAXI RANK TURN LEFT INTO P222 TURN LEFT INTO N2 STRAIGHT PASS HLUHLUWE, MTUBATUBA STRAIGHT THEN TURN RIGHT INTO P23 STRAIGHT AND THE SAME ROUTE. 12.18 (APPERC2783073 - JOZINI TO MKHUZE FROM JOZINI TAXI RANK LEFT INTO N2 TAKE LEFT INTO KINGFISH LEFT INTO KLEBE UP TO MKHUZE TAXI RANK AND RETURN WITH PASSENGERS USING THE SAME ROUTE. 12.19 (APPERC2783073 - JOZINI TO KWANGWANASE FROM JOZINI TAXI RANK TURN RIGHT INTO P322 IN T-JUCTION TURN RIGHT INTO P433 STRAIGHT TO KWANGWANASE TAXI RANK AND RETURN WITH PASSENGER 12.19 (APPERC2783171 - JOZINI TO KWANGWANASE FROM JOZINI TAXI RANK TURN RIGHT INTO P322 IN T-JUCTION TURN RIGHT INTO P433 STRAIGHT TO KWANGWANASE TAXI RANK AND RETURN VP. PASSENGERS USING THE SAME ROUTE. 12.20 (APPERC2783171 - JOZINI TO CALTONVILLE FROM JOZINI TAXI RANK TURN LEFT INTO P322. TURN RIGHT INTO N2 STRAIGHT PASS PONGOLA STRAIGHT PASS PIET RITIEF PASS ERMELO JO N17 TURN RIGHT INTO R33 STRAIGHT TO STRAIGHT PASS PIET RITIEF PASS ERMELO JO N17 TURN RIGHT INTO R35 STRAIGHT PASS ERMELO JO N17 TURN RIGHT INTO R32 UP TO CARLTONVILLE AND RETURN WITH PASSENGERS USING THE SAME ROUTE. 12.21 (KZPREC783207 - JOZINI TO JOHANNESBURG FROM JOZINI TAXI RANK TURN LEFT INTO P322 TURN RIGHT INTO N2 STRAIGHT INTO P0NGOLA, PIET RETIEF TURN RIGHT TOR R23. TURN LEFT TO WIGHT RAYS TREET R37 TO SETHAL, TIRCHCARD, KINROSO EDVON SPRINGS, TURN RIGHT TON P32 LIVEN RIGHT TOR R32. TURN LEFT TO WIGHT RAYS TREET R37 TO SETHAL, TIRCHCARD, KINROSO EDVON SPRINGS, TURN RIGHT TO P32, OR ERMELO JOIN NY STRAIGHT THEN TURN RIGHT THEN TURN RIGHT INTO N2 STRAIGHT INTO P0NGOLA, PIET RETIEF TURN RIGHT THEN TURN RIGHT INTO N2 STRAIGHT INTO P0NGOLA, PIET RETIEF TURN RIGHT THEN TURN RIGHT INTO N3 FRANK RAYS THE R37 TO SETHAL, TIRCHCARD, KINROSO EDVON SPRINGS, TURN RIGHT INTO P32, OR ERMELO JOIN NY STRAIGHT THEN TURN RIGHT INTO N3 STRAIGHT TO B20, TURN LEFT TO WIGHT R31, TURN LEFT TO WIGHT R31, TURN LEFT TO THE R31 LEFT TO TO P32 TURN RIGHT INTO N2 STRAIGHT IN		110VIIICE OF INVALUATION TO THE PROPERTY OF TH
USING THE SAME ROUTE. 12.17 (XZPREGOSSIGAL - JOZDIN TO EMPANGEN) FOOL SIZENI TAY RAINE TURN LEFT INTO ROS? TURN LEFT INTO NO STRANGHT PASS MUBILIFILITY. BYTHING THE TURN RIGHT INTO PASSENGERS USING THE SAME ROUTE. 12.18 (XZPREGOZSIGAT - JOZDIN TO MANUZE 13.19 (XZPREGOZSIGAT - JOZDIN TO MANUZE 14.19 (XZPREGOZSIGAT). AND THE SAME ROUTE. 15.19 (XZPREGOZSIGAT - JOZDIN TO MANUZE FOOL SIZENI TAY RAINE LEFT INTO NO TAKE LEFT INTO KINGFISH LEFT INTO KLEBE UP TO MKHUZE TAXI RAINK AND RETURN WITH PASSENGER 15.19 (XZPREGOZSIGAT - JOZDIN TO KWANGWANASE FROM JOZDIN TAXI RAINE TURN RIGHT INTO PASS TAXI THE TIMO TO THEN RIGHT INTO PASS STRAIGHT TO KWANGWANASE TAXI RAINK AND RETURN WITH PASSENGER 15.20 (XZPREGOZSIGAT - JOZDIN TO CALTOWILLE FROM JOZDIN TAXI RAINE TURN LEFT INTO PREZ TURN RIGHT INTO NZ STRAIGHT PASS PONGOLA STRAIGHT PASS PIET RITIEF PASS EMBELO JO THE TIMO THE RIGHT STATE ON STRAIGHT, TURN LEFT INTO RES STRAIGHT PASS KLERSDORP THEN TURN RIGHT INTO RES UP TO CARLTOWILLE AND RETURN WITH PASSENGERE USING THE SAME ROUTE. 15.21 (XZPREGOZSIGAT) - JOZDIN TO JOZDINANESSURG FROM JOZDIN TAXI RAIN TURN LEFT INTO PREZ TURN RIGHT INTO NZ STRAIGHT PASS PIET RITIEF PASS EMBELO JO MIT TURN RIGHT STATE ON STRAIGHT, TURN LEFT RITIER FOR STRAIGHT PASS KLERSDORP THEN TURN RIGHT INTO RES UP TO CARLTOWILLE AND RETURN WITH PASSENGERE USING THE SAME ROUTE. 15.22 (XZPREGOZSIGAT) - JOZDIN TO JOZDINANESSURG FROM JOZDIN TAXI RAIN KINN LEFT THO PERZ TURN RIGHT INTO NZ STRAIGHT INTO PONGOLA, PIET RETIEF TURN RIGHT TO RZS, TURN LIEFT TO MURRAY STREET RES TO BETHAL, TRICHARD, KINNOSS DEVON SPRINGS, TURN RIGHT INTO PONGOLA, PIET RETIEF TURN RIGHT TO RZS, TURN LIEFT TO MURRAY STREET RES TO BETHAL, TRICHARD, KINNOSS DEVON SPRINGS, TURN RIGHT INTO PONGOLA, PIET RETIEF TURN RIGHT TO RZS, TURN RIGHT TON NZ STRAIGHT TON DEVILLERS TO PARK CITY AND RETURN WITH PASSENGERS JOZDIN TO JOHANNESBURG (ALTERNATIVE) FROM JOZDIN TAXI RAINK TURN LEFT TON DESZ TURN RIGHT INTO NZ STRAIGHT INTO PONGOLA, PIET RETIEF TURN RIGHT THO RZS, TURN RIG	12.16	KZPRERC2762975 - JOZINI TO MTUBATUBA
FROM JOZINI TAX HANK TURN LEFT BY DISC. TURN LEFT INTO RIS STRAIGHT PASS HLUHLUWE, MTUBATUBA STRAIGHT THEN TURN RIGHT INTO PASSENGERS USING THE SAME ROUTE. 12.16 KZPRERCZ783073 - JOZINI TO KMCHUZE FROM JOZINI TAXI RANK LEFT INTO NET AKE LEFT INTO KINGFISH LEFT INTO KLEBE UP TO MKHUZE TAXI RANK AND RETURN WITH PASSENGERS USING THE SAME ROUTE. 12.17 KZPRERCZ783073 - JOZINI TO KWANGWANASE FROM JOZINI TAXI RANK LEFT INTO NET AKE LEFT INTO KINGFISH LEFT INTO KLEBE UP TO MKHUZE TAXI RANK AND RETURN WITH PASSENGERS USING THE SAME ROUTE. 12.18 KZPRERCZ783123 - JOZINI TO KWANGWANASE FROM JOZINI TAXI RANK TURN RIGHT INTO PS22 IN T-JUCTION TURN RIGHT INTO P443 STRAIGHT TO KWANGWANASE TAXI RANK AND RETURN WITH PASSENGERS USING THE SAME ROUTE. 12.20 KZPRERCZ783124 - JOZINI TO CALTOWILLE FROM JOZINI TAXI RANK TURN LEFT WITO P822 TURN RIGHT INTO R2 STRAIGHT PASS PONGOLA STRAIGHT PASS PIET RITTEF PASS ERMELO JOZINI TO JOHANNESBURG RUSH THE ABASE ROUTE. 12.21 KZPRERCZ783220 - JOZINI TO JOHANNESBURG FROM JOZINI TAXI RANK TURN LEFT HITO P822 TURN RIGHT INTO R2 STRAIGHT INTO PONGOLA, PIET RETIEF TURN RIGHT TO R23, TURN LEFT THE MARRY STREET R23 DE GETWAL, TREVARSA, INCRESS PECON SPRINSS, TURN RIGHT BS1, PULK KRUGER HOOFWEG, TURN LEFT TO MIGHT INTO RISSIN TURN RIGHT TO R3 STRAIGHT INTO PONGOLA, PIET RETIEF TURN RIGHT TO R23, TURN LEFT TO RIGHT IN STRAIGHT INTO JOC SLOVO TURN LEFT TO RANK CITY AND RETURN OR TURN TO JOC SLOVO TURN LEFT TO MIGHT INTO RIGHT DEVILLERS TO PARK CITY AND RETURN OR TURN TO JOC SLOVO TURN LEFT TO MIGHT INTO RIGHT DEVILLERS TO PARK CITY AND RETURN OR TURN TO JOC SLOVO TURN LEFT TURN RIGHT TO R23. TURN RIGHT TO R23 TURN RIGHT TO PROBLEM FROM THE RANK TURN RIGHT TO R23. TURN RIGHT TO R3 STRAIGHT INTO PONGOLA, PIET RETIEF TURN RIGHT TO R3 TURN RIGHT TO SESTIONAL TURN RIGHT TO JOCAL PLANT RIGHT TO R3 STRAIGHT MIGHT RIGHT RIGH		FROM JOZINI TO MTUBATUBA TAXI RANK USING EAGLE TURN LEFT ON N2 TURN LEFT INTO R102 TO MTUBATUBA AND RETURN WITH PASSENGER USING THE SAME ROUTE.
PAYS STRAIGHT AND TURN LEFT INTO MAIN ROAD THEN TURN RIGHT INTO TANNER ROAD UP TO B-RANK TAXI RANK AND RETURN WITH PASSENGER SURNOT THE SAME ROUTE. 12.19 KZPRERCZ78312 - JOZINI TO MARUZE FET INTO KINGFISH LEFT INTO KLEBE UP TO MKHUZE TAXI RANK AND RETURN WITH PASSENGER USING THE SAME ROUTE. 12.19 KZPRERCZ78312 - JOZINI TO KWANGWANASE FROM JOZINI TAXI RANK TURN RIGHT INTO PS22 IN T-JUCTION TURN RIGHT INTO P43 STRAIGHT TO KWANGWANASE TAXI RANK AND RETURN WITH PASSENGER USING THE SAME ROUTE. 12.20 KZPRERCZ78311 - JOZINI TO KWANGWANASE FROM JOZINI TAXI RANK TURN LEFT INTO PS22. TURN RIGHT INTO N2 STRAIGHT PASS POMGOLA STRAIGHT FASS PIET RITIEF PASS EMELO. JO IN TO TURN RIGHT INTO N3 STRAIGHT, TURN LEFT INTO RESSENGED USING THE SAME ROUTE. 12.21 KZPRERCZ78321 - JOZINI TO JOHANNESBURG FROM JOZINI TAXI RANK TURN LEFT INTO PS22. TURN RIGHT INTO N2 STRAIGHT PASS POMGOLA STRAIGHT FASS PIET RITIEF PASS EMELO. JO IN TO TURN RIGHT INTO RESSENGERS USING THE SAME ROUTE. 12.22 KZPRERCZ78320 - JOZINI TO JOHANNESBURG FROM JOZINI TAXI RANK TURN LEFT WITO PS25 TURN RIGHT INTO N2 STRAIGHT PASS KLERSDORP THEN TURN RIGHT TO RE3 TURN RIGHT FOR SAME ROUTE. 12.24 KZPRERCZ78320 - JOZINI TO JOHANNESBURG FROM JOZINI TAXI RANK TURN LEFT WITO PS25 TURN RIGHT INTO N2 STRAIGHT INTO PX3 OLD PIET RETIER TURN RIGHT TO REA TURN RIGHT INTO SAME STRAIGHT INTO PX STRAIGHT INTO RIGHT INTO RIG	12.17	KZPRERC2763024 - JOZINI TO EMPANGENI
FROM JOZINI TAXI RANK LEFT INTO N2 TAKE LEFT INTO KINGFISH LEFT INTO KLEBE UP TO MKHUZE TAXI RANK AND RETURN WITH PASSENGER 12.19 KZPPERCZ763122 JOZINI TO KWANGWANASE FROM JOZINI TAXI RANK TURN IGIGHT INTO PS22 IN T-JUCTION TURN RIGHT INTO P443 STRAIGHT TO KWANGWANASE TAXI RANK AND RETURN VP. PASSENGERS USING THE SAME ROUTE. 12.20 KZPRERCZ763171 - JOZINI TO GALTONVILLE FROM JOZINI TAXI RANK TURN LEFT INTO P522 IN T-JUCTION TURN RIGHT INTO P443 STRAIGHT TO KWANGWANASE TAXI RANK AND RETURN VP. PASSENGERS USING THE SAME ROUTE. 12.21 KZPRERCZ763171 - JOZINI TO GALTONVILLE FROM JOZINI TAXI RANK TURN LEFT INTO P522. TURN RIGHT INTO N2 STRAIGHT PASS PONGOLA STRAIGHT PASS PIET RITIEF PASS ERMELO JO N YT TURN RIGHT INTO RASENGERS USING THE SAME ROUTE. 12.22 KZPRERCZ763220 - JOZINI TO JOHANNESSUNG FROM JOZINI TAXI RANK TURN LEFT INTO P522 TURN RIGHT INTO N2 STRAIGHT INTO PONGOLA, PIET RETIEF TURN RIGHT TO R23. TURN LEFT TO WOOTHERKER TO BENON RANK, TURN LEFT TO R21 TO BOKSSUNG TURN LEFT TO VOOTHERKER TO BENON RANK, TURN LEFT TO R21 TO BOKSSUNG TURN LEFT TO VOOTHERKER TO BENON RANK, TURN LEFT TO R21 TO BOKSSUNG TURN LEFT TO R21. TURN RIGHT TO R22. TURN LEFT TO WOOTHERKER TO SAME ROUTE. JOZINI TO JOHANNESSUNG (ALTERNATUE) JOZINI TO JOHANNESSUNG (ALTERNATUE) FROM JOZINI TAXI RANK TURN LEFT INTO P522 TURN RIGHT TO SET STRAIGHT INTO PONGOLA, PIET RETIEF TURN RIGHT TO R23. TURN LEFT TO THE THE THE TURN RIGHT TO PASSENGERS. JOZINI TAXI RANK TURN LEFT INTO P522 TURN RIGHT TOWN LEFT TO BENON REPORD OF THE THE THE TURN RIGHT TOWN THE PASSENGERS. JOZINI TAXI RANK TURN LEFT INTO P522 TURN RIGHT TOWN SETRAIGHT INTO PONGOLA, PIET RETIEF TURN RIGHT TOWN TOWN TOWN TOWN TOWN TOWN TOWN TOW		
USING THE SAME ROUTE. 12.19 (XZPREGZ78122 - JOZINI TO KWANGWANASE FROM JOZINI TAXI RANK TURN RIGHT INTO PS22 IN T-JUCTION TURN RIGHT INTO P443 STRAIGHT TO KWANGWANASE TAXI RANK AND RETURN V PASSENGERS USING THE SAME ROUTE. 12.20 (XZPREGZ78171 - JOZINI TO GALTONIULE FROM JOZINI TAXI RANK TURN LEFT INTO PS22 TURN RIGHT INTO N2 STRAIGHT PASS PONGOLA STRAIGHT PASS PIET RITTEF PASS ERMELO, JO NT TURN RIGHT INTO NS STRAIGHT, TURN LEFT INTO R23 STRAIGHT PASS NONGOLA STRAIGHT PASS PIET RITTEF PASS ERMELO, JO NT TURN RIGHT INTO NS STRAIGHT, TURN LEFT INTO R23 STRAIGHT PASS KLERBOORP THEN TURN RIGHT INTO R23 UP TO CARLTONVILLE AND RETURN WITH PASSENGERS USING THE SAME ROUTE. 12.21 (XZPREGZ763220 - JOZINI TO JOHANNESBURG FROM JOZINI TAXI RANK TURN LEFT INTO P922 TURN RIGHT INTO N2 STRAIGHT INTO PONGOLA, PIET RETIEF TURN RIGHT TO R23, TURN LEFT TO MIRRAY STREET R29 TO BETHAL, TRICHARD, KINNOSE DEVON SPRINGS, TURN RIGHT RIS, PAUL KRUGER HOOFWEG, TURN LEFT TO WOOTH THE RIGHT TO BENOM HANK, TURN LEFT TO PATE OR SORSBURG TURN RIGHT TO R3, PAUL KRUGER HOOFWEG, TURN LEFT TO WOOTH STRAIGHT TO BE STRAIGHT HEN TURN RIGHT TO R3, JOZINI TO JOHANNESBURG (ALTERNATIVE) SJOVO TURN LEFT TO WOLMARANE TURN LEFT TO RTO SORSBURG TURN RIGHT RIS, PAUL KRUGER HOOFWEG, TURN LEFT TO JOE SJOVO TURN LEFT TO WOLMARANE TURN LEFT TO PASSEN THE PROPERTY OF THE PASSENGERS. JOZINI TO JOHANNESBURG (ALTERNATIVE) FROM JOZINI TAXI RANK TURN LEFT TO DESSE TURN RIGHT INTO N2 STRAIGHT INTO PONGOLA, PIET RETIEF TURN RIGHT TO R23, TURN LEFT TO WOTH THE PASSENGERS AND SPRINGS INTO TURN RIGHT TO WERE TO RESERVE THE TO RIGHT RIS, TURN LEFT TO MEAN TO RESERVE THE TO RIGHT RIS, RANK TURN TO PARTATION STREET TO RIGHT TO N2 THE PASSEN RISK RICH TO BENON IT RANK TURN TO PARTATION STREET M2, TURN LEFT TO RIGHT INTO N2 THEN RIGHT INTO RIGHT INTO RIGHT INTO RES TURN WITH PASSENGERS USING THE SAME ROUTE. 12.22 KZPREGZZ63316 - JOZINI TO LULNOI FROM JOZINI TAXI RANK TURN LEFT INTO PS22 TURN LEFT INTO N2 THEN TURN RIGHT INTO RES. TURN RIGHT INTO RES DIT O NONGOMA TAXI FROM	12.18	KZPRERC2763073 - JOZINI TO MKHUZE
FROM JOZINI TAXI RANK TURN BIGHT INTO PS22 IN T-JUCTION TURN RIGHT INTO P443 STRAIGHT TO KWANGWANASE TAXI RANK AND RETURN V PASSENGERS USING THE SAME ROUTE. 2. KZPREGZ783711 - JOZINI TO CALTOWILLE FROM JOZINI TAXI RANK TURN LEFT INTO P522 TURN RIGHT INTO N2 STRAIGHT PASS PONGOLA STRAIGHT PASS PIET RITIEF PASS ERMELO. JO NYT TURN RIGHT INTO NS STRAIGHT, TIRN LEFT INTO P522 TURN RIGHT INTO N2 STRAIGHT PASS PONGOLA STRAIGHT PASS PIET RITIEF PASS ERMELO. JO NYT TURN RIGHT INTO NS STRAIGHT, TIRN LEFT INTO P522 TURN RIGHT INTO N2 STRAIGHT PASS KLERSDORP THEN TURN RIGHT INTO R23 UP TO CARLTOWILLE AN RETURN WITH PASSENGERS USING THE SAME ROUTE. 2. THE SAME ROUTE. 2. THE SAME ROUTE. 2. THE SAME ROUTE STRAIGHT PASS KLERSDORP THEN TURN RIGHT INTO R23 UP TO CARLTOWILLE AN RETURN WITH PASSENGERS USING THE SAME ROUTE. 3. THE SAME ROUTE STRAIGHT STRAIGHT TO P522 TURN RIGHT INTO N2 STRAIGHT INTO PONGOLA, PIET RETIEF TURN RIGHT TO R23. TURN LEFT TO MURRAY STREET R29 TO BETHAL. THICHARD, KINNOSE DEVON SPRINGS. TURN RIGHT RS1, PAUL KRUGER HOOFWEG, TURN LEFT TO MORNAY STREET R29 TO BEXESURG TURN RIGHT SID. PAUL KRUGER HOOFWEG, TURN LEFT TO WOLMARANE TURN LEFT HARRISSON TURN LEFT TO PARK CITY AND RETURN WITH PASSENGERS. JOZINI TO JOHANNESBURG (LITERNATIVE) JOZINI TO JOHANNESBURG (LITERNATIVE) FROM JOZINI TAXI RANK TURN LEFT INTO P522 TURN RIGHT INTO N2 STRAIGHT INTO PONGOLA, PIET RETIEF TURN RIGHT TO R23. TURN LEFT TO THEN TURN RIGHT TO STRAIGHT STRAIGHT STRAIGHT SO BENON TO RANK TURN RIGHT STRAIGHT TO BENON TO RANK TURN TO PARK CITY AND RETURN WITH PASSENGERS. JOZINI TO JOHANNESBURG (LITERNATIVE) FROM JOZINI TAXI RANK TURN LEFT INTO P522 TURN LEFT TO TO BENTAL AT TURN RIGHT TINTO PARK CITY IN JOHANNESBURG ON TURN LEFT LOC SLOVO, TURN LEFT TO WOLMARRIN AND TURN LEFT TO RISSIK TURN RIGHT INTO R818, TURN RIGHT INTO R86 TURN LEFT LOC SLOVO, TURN LEFT TO WOLMARRIN AND TURN LEFT TO THE TURN RIGHT INTO R818, TURN RIGHT INTO R86 UP TO NONGOMA FROM JOZINI TAXI RANK TURN LEFT INTO P522 TURN LEFT TO N2 THEN		FROM JOZINI TAXI RANK LEFT INTO N2 TAKE LEFT INTO KINGFISH LEFT INTO KLEBE UP TO MKHUZE TAXI RANK AND RETURN WITH PASSENGERS USING THE SAME ROUTE.
PASSENGERS USING THE SAME ROUTE. 12.20 KZPRERCZ783171 - JOZINI TO CALTONVILLE FROM JOZINI TAXI RANK TURN LEFT INTO PS22, TURN RIGHT INTO N2 STRAIGHT PASS PONGOLA STRAIGHT PASS PIET RITIEF PASS ERMELO JO N17 TURN RIGHT INTO N3 STRAIGHT, TURN LEFT INTO R29 STRAIGHT PASS KLERSDORP THEN TURN RIGHT INTO R29 UP TO CARLTONVILLE AND RETURN WITH PASSENGERS USING THE SAME ROUTE. 12.21 KZPRERCZ783220 - JOZINI TO JOHANNESBURG FROM JOZINI TAXI RANK TURN LEFT INTO PS22 TURN RIGHT INTO N2 STRAIGHT INTO PONGOLA, PIET RETIEF TURN RIGHT TO R23 TURN LEFT TO WORTH AND RAY STREET R89 TO BETHALL TRICHARD, KINROSE DEVON SPRINGS. TURN IGHT RIS I PAUL KRUGER HOOPING TURN LEFT TO WOORTHEKKER TO BENON HEAKT TURN LEFT TO PASS TO BETHALL TRICHARD. KINROSE DEVON SPRINGS. TURN IGHT RIS I PAUL KRUGER HOOPING TURN LEFT TO WOORTHEKKER TO BENON HEAKT TURN LEFT TO WOORTHEKKER TOWN TO WOORTHEKER STRAIGHT TO BENON IT THEN TURN RIGHT TO WOORTHEKKER STRAIGHT TO BENON IT RANK TURN TO PONGOLA PIET TO WOOLTHEKKER STRAIGHT TO BENON IT RANK TURN TO PONGOLA PIET TO WOOLTHEKKER STRAIGHT TO BENON IT RANK TURN TO PONGOLA PIET TO WOOLTHEKKER STRAIGHT TO BENON IT RANK TURN TO PONGOLA PIET TO WOOLTHEKKER STRAIGHT TO BENON IT RANK TURN TO PONGOLA PIET TO WOOLTHEKER STRAIGHT TO BENON TO BENON IT RANK TURN TO STREAT WE TURN LEFT INTO POSSE TURN LEFT TO WOOLTH WOORTH WOOLTH TO WOORTH WOORTH WOORTH PONGOLA PIET TO WOOLTH WOOLTH PONGOLA PIET TO WOOLTH WOOLTH PONGOLA PIET T	12.19	KZPRERC2763122 - JOZINI TO KWANGWANASE
FROM JOZINI TAXI RANK TURN LEFT INTO PS22. TURN RIGHT INTO N2 STRAIGHT PASS PONGOLA STRAIGHT PASS PIET RITIEF PASS ERMELO JO N17 TURN RIGHT INTO N3 STRAIGHT, TURN LEFT INTO R29 STRAIGHT PASS KLERSDORP THEN TURN RIGHT INTO R29 UP TO CARLTONVILLE AND RETURN WITH PASSENGERS USING THE SAME ROUTE. 12.21 KZPRERCZ783220 - JOZINI TO JOHANNESBURG FROM JOZINI TAXI RANK TURN LEFT INTO PS22 TURN RIGHT INTO N2 STRAIGHT INTO PONGOLA, PIET RETIEF TURN RIGHT TO R23, TURN LEFT TO WORTREKKER TO BETNAL. TRICHARD, KINROSE DEVON SPRINGS, TURN RIGHT RS1, PALK RIGGER HOOPWEG, TURN LEFT TO YOORTREKKER TO BERNAL. TRICHARD, KINROSE DEVON SPRINGS, TURN RIGHT RS2, DE BRIMELO JOHN 17 STRAIGHT THEN TURN RIGHT INTO M2, TURN LEFT TO TO BOKSBURG TURN RIGHT TO R29. OR ERMELO JOHN 17 STRAIGHT THEN TURN RIGHT INTO M3 STRAIGHT, TURN RIGHT INTO M2, TURN LEFT TO BOKSBURG TURN RIGHT TO R29. OR ERMELO JOHN 17 STRAIGHT THEN TURN RIGHT BY TO BURN LEFT TO BURN LEFT TO BURN RIGHT TO R29. OR ERMELO JOHN 17 STRAIGHT THEN TURN LEFT TO SULVE RESEARCH. JOZINI TO JOHANNESBURG (ALTERNATIVE) FROM JOZINI TAXI RANK TURN LEFT INTO PS22 TURN RIGHT TO N2 STRAIGHT INTO PONGOLA, PIET RETIEF TURN RIGHT TO R23, TURN LEFT TO THEN RIGHT TO TURN RIGHT BY THE TURN RIGHT BY THE TURN RIGHT BY THE TURN RIGHT TO MSHRAY STREET R29 TO BETHAL. TRICHARD, KINROSE ALERDA AND SPRINGS N7 TURN RIGHT TO BENONIT RANK TURN TO PONGOLA, PIET RETIEF TURN RIGHT TO BENONIT RANK TURN TO PONGOLA PIET RETIEF TURN RIGHT TO BENONIT RANK TURN TO PONGOLA PIET RETIEF TURN RIGHT TO BENONIT RANK TURN TO PONGOLA AND SPRINGS N7 TURN RIGHT TO BENONIT RANK TURN TO PONGOLA AND SPRINGS N7 TURN RIGHT TO BENONIT RANK TURN TO PONGOLA AND SPRINGS N7 TURN RIGHT TO BENONIT RANK TURN TO PONGOLA AND SPRINGS N7 TURN RIGHT TO BENONIT RANK TURN TO PONGOLA AND SPRINGS N7 TURN RIGHT TO BENONIT RANK TURN TO PONGOLA AND SPRINGS N7 TURN RIGHT TO BENONIT RANK TURN TO PONGOLA AND SPRINGS N7 TURN RIGHT TO BENONIT RANK TURN TO SPRING N7 TO WORTH RANK TURN RIGHT TO SPRING N7 TURN RIGHT TO SPRING N7 TURN RIGHT TO NOTAR PARK TURN RI		FROM JOZINI TAXI RANK TURN RIGHT INTO P522 IN T-JUCTION TURN RIGHT INTO P443 STRAIGHT TO KWANGWANASE TAXI RANK AND RETURN WITH PASSENGERS USING THE SAME ROUTE.
N17 TURN RIGHT INTO N3 STRAIGHT, TURN LEFT INTO R29 STRAIGHT PASS KLERSDORP THEN TURN RIGHT INTO R29 UP TO CARLTONVILLE AND RETURN WITH PASSENGERS USING THE SAME ROUTE. 12.21 KZPRERC2783220 - JOZINI TO JOHANNESBURG FROM JOZINI TAXI RANK TURN LEFT INTO P522 TURN RIGHT INTO N2 STRAIGHT INTO P0NGOLA, PIET RETIEF TURN RIGHT TO R23, TURN LEFT INTO WORTREKKER TO BENON! RANK, TURN LEFT IT O R21 TO BOKSSINGS TURN RIGHT R51, PAUL KRUGER HOOFWEG, TURN LEFT TO WORTREKKER TO BENON! RANK, TURN LEFT TO R21 TO BOKSSINGS TURN RIGHT TO R29, OR ERMELO JOIN NT? STRAIGHT THEN TURN RIGHT IN STRAIGHT. TURN RIGHT TO R21 TO RESEN AND THEN TURN RIGHT DO P32, LOOK TURN LEFT TO WOLMARANE TURN LEFT TO R35SK AND THEN TURN RIGHT DO P32, LOOK TURN WITH PASSENGERS. JOZNIT OT JOHANNESBURG (LATERNATIVE) FROM JOZINI TAXI RANK TURN LEFT INTO P522 TURN RIGHT INTO N2 STRAIGHT INTO P0NGOLA, PIET RETIEF TURN RIGHT TO R23, TURN LEFT TO THEN TURN RIGHT TO R29, TURN LEFT TO WORTREKER STRAIGHT WYFOELAAN R29, TURN RIGHT STRAIGHT WAS STREET R29 TO BETTAL, TRICHARD, KINROSE ALENDRA AND SPRINGS NT? TURN RIGHT VYFOELAAN R29, TURN RIGHT STRAIGHT WAS STRAIGHT WYFOELAAN R29, TURN RIGHT STRAIGHT WAS RIGHT WOYFOELAAN R29, TURN RIGHT STRAIGHT WAS RIGHT WOYFOELAAN R29, TURN RIGHT OWORTREKKER STRAIGHT BENON TO RANK TOWN THE SAME ROUTES. 12.22 KZPRERC2763269 - JOZINI TO ULUNDI FROM JOZINI TAXI RANK TURN LEFT INTO P522 TURN LEFT INTO N2 THEN TURN RIGHT INTO R618, TURN RIGHT INTO R66 STRAIGHT AND TURN RIGHT WAS READ W	12.20	KZPRERC2763171 - JOZINI TO CALTONVILLE
FROM JOZINI TAXI RANK TURN LEFT INTO P522 TURN RIGHT INTO N2 STRAIGHT INTO PONGOLA, PIET RETIEF TURN RIGHT TO R23, TURN LEFT TO MURRAY STREET R29 TO SETHAL, TRICHARD, KINROSE DEVON SPRINGS, TURN RIGHT R51, PAUL KRUGER HOOPWEG, TURN LEFT TO YOOTREKKER TO BENOM RANK, TURN LEFT INTO RISSING TURN RIGHT TO R29, OR EMBLEO JOIN N17 STRAIGHT. TURN RIGHT INTO R3 TRAIGHT, TURN RIGHT INTO M2, TURN LEFT INTO RISSING AND THEN TURN RIGHT DEVOLUTION N17 STRAIGHT. TURN RIGHT TO R15 N R3 STRAIGHT, TURN RIGHT INTO M2, TURN LEFT HARRISSON TURN LEFT DEVOLUTION. TO THE TO PARK CITY AND RETURN WITH PASSENGERS. JOZINI TO JOHANNESBURG (ALTERNATIVE) FROM JOZINI TAXI RANK TURN LEFT INTO P522 TURN RIGHT INTO N2 STRAIGHT INTO PONGOLA, PIET RETIEF TURN RIGHT TO R3 STURN LEFT TO MURRAY STREET R29 TO BETHAL. TRICHARD, KINROSE ALENDRA AND SPRINGS N17 TURN RIGHT TO WITH R11, TURN LEFT TO MURRAY STREET R29 TO BETHAL. TRICHARD, KINROSE ALENDRA AND SPRINGS N17 TURN RIGHT WYFDELAND R29, TURN RIGHT R51 PAUL KRUGER HOOPWEG TURN LEFT TO BENONI R29 TURN LEFT TO VOORTREKKER STRAIGHT TO BENONI TANK TURN TO PIANTATION STREET M2. TURN LEFT TO RISSIN TURN RIGHT WITH SANK TURN RIGHT WITH SOME AND STREET R3 TO BENONI TO SENONI THE SAME ROUTES. KZPRERCZ763269 - JOZINI TO ULUNDI R22 KZPRERCZ763269 - JOZINI TO ULUNDI FROM JOZINI TAXI RANK TURN LEFT INTO P522 TURN LEFT NTO N2 THEN TURN RIGHT INTO R618, TURN RIGHT INTO R66 STRAIGHT AND TURN R AGAN IN PRINCESS MAGOGO UP TO ULUNDI TAXI RANK DROP OFF AND RETURN WITH PASSENGERS USING THE SAME ROUTE. 12.24 KZPRERCZ763318 - JOZINI TO NONGOMA FROM JOZINI TAXI RANK TURN LEFT INTO P522. TURN LEFT NTO N2 THEN TURN RIGHT INTO R618, TURN RIGHT INTO R66 UP TO NONGOMA TAXI R BOND TO RETURN WITH PASSENGERS USING THE SAME ROUTE. 12.25 KZPRERCZ7636316 - JOZINI TO GOLELA FROM JOZINI TAXI RANK TURN LEFT INTO P522. TURN RIGHT INTO N2 AND TURN RIGHT INTO NO NAME ROAD GRAVELL ROAD UP TO GOLELA AN RETURN WITH PASSENGERS USING THE SAME ROUTE. 12.26 KZPRERCZ763636 - JOZINI TO MABIBI FROM JOZINI TAXI RANK TURN LEFT INTO P522		FROM JOZINI TAXI RANK TURN LEFT INTO P522, TURN RIGHT INTO N2 STRAIGHT PASS PONGOLA STRAIGHT PASS PIET RITIEF PASS ERMELO JOIN N17 TURN RIGHT INTO N3 STRAIGHT, TURN LEFT INTO R29 STRAIGHT PASS KLERSDORP THEN TURN RIGHT INTO R23 UP TO CARLTONVILLE AND RETURN WITH PASSENGERS USING THE SAME ROUTE.
MURRAY STREET R29 TO BETHAL, TRICHARD, KINROSE DEVON SPRINGS, TURN RIGHT TO R29, OR ERMELO JOIN NT STRAIGHT THEN TURN RIGHT INTO M2 TURN LEFT TO R20 TO BOXSBURG TURN RIGHT TO R29, OR ERMELO JOIN NT STRAIGHT THEN TURN RIGHT INTO M2. TURN LEFT INTO RISSK AND THEN TURN RIGHT DEVILLIERS TO PARK CITY AND RETURN OR TURN TO JOE SLOVO TURN LEFT TO WOLMARANE TURN LEFT HARRISSON TURN LEFT DEVILLIERS TO PARK CITY AND RETURN WITH PASSENGERS. JOZINI TO JOHANNESBURG (ALTERNATIVE) FROM JOZINI TAXI RAMK TURN LEFT INTO PS22 TURN RIGHT INTO N2 STRAIGHT INTO POMGOLA, PIET RETIET FURN RIGHT TO R23, TURN LEFT RIGHT TO MURRAY STRAIGHT INTO POMGOLA, PIET RETIET FURN RIGHT TO R23, TURN LEFT RIGHT TO MURRAY STREET R29 TO BETHAL TRECHARD, KINROSE ALENDRA AND SPRINGS M17 TURN RIGHT TO WERD AND THE RETIET FURN RIGHT TO MURRAY STREET R20 TO BETHAL TRECHARD, KINROSE ALENDRA AND SPRINGS M17 TURN RIGHT TO MURRAY STREET R20 TO BETHAL TRECHARD, KINROSE ALENDRA AND SPRINGS M17 TURN RIGHT TO MURRAY STREET R20 TO BETHAL TRECHARD. KINROSE ALENDRA AND SPRINGS M17 TURN RIGHT TO BENOMI THAN TURN TO PANATATION STREET R20 THE TO MURRAY TO BENOMI R20 TURN LEFT TO THE RIGHT TO BENOMI R20 TURN LEFT TO WOLMARINE AND TURN RIGHT TO BENOMI R20 TURN LEFT TO WOLMARINE AND TURN RIGHT TO BENOMI R20 TURN LEFT TO WOLMARINE AND TURN LEFT TO WOLMARINE AND TURN RIGHT TO BENOMI R20 TURN RIGHT TO WOLMARINE SURGE AND RETURN WITH PASSENGERS WISING THE SAME ROUTE. 12.22 KZPRERCZ763269 - JOZINI TO ULUNDI TAXI RANK DROP OFF AND RETURN WITH PASSENGERS USING THE SAME ROUTE. 12.23 KZPRERCZ763378 - JOZINI TO NONGOMA FROM JOZINI TAXI RANK TURN LEFT INTO P522 TURN LEFT INTO N2 THEN TURN RIGHT INTO R618, TURN RIGHT INTO R66 UP TO NONGOMA TAXI FOR THE SAME ROUTE. 12.24 KZPRERCZ763378 - JOZINI TO NONGOMA FROM JOZINI TAXI RANK TURN LEFT INTO P522, TURN RIGHT INTO N2 THEN TURN RIGHT INTO P450 UP TO HLABISA TAXI RANK DROP OFF AND RETURN WITH PASSENGERS USING THE SAME ROUTE. 12.25 KZPRERCZ763696 - JOZINI TO STANGER FROM JOZINI TAXI RANK TURN LEFT INTO P522, TURN RIGHT INTO N2 THE	12.21	KZPRERC2763220 - JOZINI TO JOHANNESBURG
FROM JOZINI TAXI RANK TURN LEFT INTO P522 TURN RIGHT INTO N2 STRAIGHT INTO PONGOLA, PIET RETIEF TURN RIGHT TO R23, TURN LEFT TO THEN TURN RIGHT R11, TURN LEFT IN MURRAY STREET R29 TO BETHAL, TRICHARD, KINROSS A LAEDRA AND SPRINGS N17 TURN RIGHT VYFOELAAN R29, TURN RIGHT STRAULK TURN RIGHT TO R10 STRAIGHT TO BENONI R29 TURN LEFT TO OCONTREKKER STRAIGHT TO BENONI R30 TURN LEFT TO OCONTREKKER STRAIGHT TO BENONI R30 TURN LEFT TO PARK CITY IN JOHANNESBURG OR TURN LEFT JOE SLOVO, TURN LEFT TO WOLMARNE AND TURN LEFT HARRISSION TO DE VILLIES TO PARK CITY IN JOHANNESBURG AND RETURN WITH PASSENUSING THE SAME ROUTES. 12.22 KZPRERC2763269 - JOZINI TO ULUNDI FROM JOZINI TAXI RANK TURN LEFT INTO P522 TURN LEFT INTO N2 THEN TURN RIGHT INTO R618, TURN RIGHT INTO R66 STRAIGHT AND TURN RAGAIN IN PRINCESS MAGGOO UP TO ULUNDI TAXI RANK DROP OFF AND RETURN WITH PASSENGERS USING THE SAME ROUTE. 12.23 KZPRERC2763318 - JOZINI TO NONGOMA FROM JOZINI TAXI RANK TURN LEFT INTO P522, TURN LEFT ON N2 THEN TURN RIGHT INTO R618, TURN RIGHT INTO R66 UP TO NONGOMA TAXI RANK DROP OFF AND RETURN WITH PASSENGERS USING THE SAME ROUTE. 12.24 KZPRERC2763367 - JOZINI TO HLABISA FROM JOZINI TAXI RANK TURN LEFT INTO P522, TURN LEFT INTO N2 THEN TURN RIGHT INTO P450 UP TO HLABISA TAXI RANK DROP OFF AND RETURN WITH PASSENGERS USING THE SAME ROUTE. 12.25 KZPRERC2763416 - JOZINI TO GOLELA FROM JOZINI TAXI RANK TURN LEFT INTO P522, TURN RIGHT INTO N2 AND TURN RIGHT INTO NO NAME ROAD GRAVELL ROAD UP TO GOLELA AN RETURN USING THE SAME ROUTE. 12.26 KZPRERC2763465 - JOZINI TO STANGER FROM JOZINI TAXI RANK TURN LEFT INTO P522, TURN RIGHT INTO N2 STRAIGHT THEN TURN LEFT INTO NO NAME ROAD AND TURN LEFT INTO STANGER PROM JOZINI TAXI RANK TURN LEFT INTO P522, TURN RIGHT INTO N2 STRAIGHT THEN TURN LEFT INTO NO NAME ROAD AND TURN LEFT INTO TAXINGER UP TO STANGER TAXI RANK AND RETURN WITH PASSENGERS USING THE SAME ROUTE. 12.26 KZPRERC276365 - JOZINI TO MABIBI FROM JOZINI TAXI RANK TURN LEFT INTO P522, TURN RIGHT INTO N2 THEN TURN LEFT INTO D9, TURN RIGHT INTO 1850		VOORTREKKER TO BENONI RANK, TURN LEFT TO R21 TO BOKSBURG TURN RIGHT TO R29, OR ERMELO JOIN N17 STRAIGHT THEN TURN RIGHT INTO N3 STRAIGHT, TURN RIGHT INTO M2, TURN LEFT INTO RISSIK AND THEN TURN RIGHT DEVILLIERS TO PARK CITY AND RETURN OR TURN TO JOE
THEN TURN RIGHT R11, TURN LEFT TO MURRAY STREET R29 TO BETHAL, TRICHADD, KINDOSE ALENDRA AND SPRINGS N17 TURN RIGHT VYFOELAAN R29, TURN RIGHT R51PAUL KRUGER HOOFWEG TURN LEFT TO BENON IT SETURN LEFT TO VOORTHERKERE STRAIGHT TO BENON IT RANK TURN TO PLANTATION STREET W2. TURN LEFT TO RISSIK TURN RIGHT DEVILLIES TO PARK CITY IN JOHANNESBURG OR TURN LEFT JOE SLOVO, TURN LEFT TO WOLMARNE AND TURN LEFT HARRISSION TO DE VILLIES TO PARK CITY IN JOHANNESBURG AND RETURN WITH PASSENCE WISING THE SAME ROUTES. 12.22 KZPRERC2763269 - JOZINI TO ULUNDI FROM JOZINI TAXI RANK TURN LEFT INTO P522 TURN LEFT INTO N2 THEN TURN RIGHT INTO R618, TURN RIGHT INTO R66 STRAIGHT AND TURN RAGAIN IN PRINCESS MAGOGO UP TO ULUNDI TAXI RANK DROP OFF AND RETURN WITH PASSENGERS USING THE SAME ROUTE. 12.23 KZPRERC2763318 - JOZINI TO NONGOMA FROM JOZINI TAXI RANK TURN LEFT INTO P522, TURN LEFT ON N2 THEN TURN RIGHT INTO R618, TURN RIGHT INTO R66 UP TO NONGOMA TAXI FOR DROP OFF AND RETURN WITH PASSENGERS USING THE SAME ROUTE. 12.24 KZPRERC2763367 - JOZINI TO HLABISA FROM JOZINI TAXI RANK TURN LEFT INTO P522, TURN LEFT INTO N2 THEN TURN RIGHT INTO P450 UP TO HLABISA TAXI RANK DROP OFF AND RETURN WITH PASSENGERS USING THE SAME ROUTE. 12.25 KZPRERC2763416 - JOZINI TO GOLELA FROM JOZINI TAXI RANK TURN LEFT INTO P522, TURN RIGHT INTO N2 AND TURN RIGHT INTO NO NAME ROAD GRAVELL ROAD UP TO GOLELA AN RETURN USING THE SAME ROUTE. 12.26 KZPRERC2763416 - JOZINI TO STANGER FROM JOZINI TAXI RANK TURN LEFT INTO P522, TURN RIGHT INTO N2 STRAIGHT THEN TURN LEFT INTO NO NAME ROAD AND TURN LEFT INTO STANGER PROM JOZINI TAXI RANK TURN LEFT INTO P522, TURN RIGHT INTO N2 STRAIGHT THEN TURN LEFT INTO NO NAME ROAD AND TURN LEFT INTO STANGER PROM JOZINI TAXI RANK TURN LEFT INTO P522, TURN RIGHT INTO P449 AND TURN LEFT INTO D9, TURN RIGHT INTO 1850 UP TO MABIBI AND RETURN USING THE SAME ROUTE. 12.27 KZPRERC2763514 - JOZINI TO BEDIHLENI FROM JOZINI TAXI RANK TURN LEFT INTO P522 TURN LEFT INTO N2 THEN TURN LEFT INTO R618, TURN LEFT INTO D180, TURN RIGHT INTO D240,		JOZINI TO JOHANNESBURG (ALTERNATIVE)
FROM JOZINI TAXI RANK TURN LEFT INTO P522 TURN LEFT INTO N2 THEN TURN RIGHT INTO R618, TURN RIGHT INTO R66 STRAIGHT AND TURN RAGAIN IN PRINCESS MAGOGO UP TO ULUNDI TAXI RANK DROP OFF AND RETURN WITH PASSENGERS USING THE SAME ROUTE. 12.23 KZPRERC2763318 - JOZINI TO NONGOMA FROM JOZINI TAXI RANK TURN LEFT INTO P522, TURN LEFT ON N2 THEN TURN RIGHT INTO R618, TURN RIGHT INTO R66 UP TO NONGOMA TAXI FOOD OFF AND RETURN WITH PASSENGERS USING THE SAME ROUTE. 12.24 KZPRERC2763367 - JOZINI TO HLABISA FROM JOZINI TAXI RANK TURN LEFT INTO P522, TURN LEFT INTO N2 THEN TURN RIGHT INTO P450 UP TO HLABISA TAXI RANK DROP OFF AND RETURN WITH PASSENGERS USING THE SAME ROUTE. 12.25 KZPRERC2763416 - JOZINI TO GOLELA FROM JOZINI TAXI RANK TURN LEFT INTO P522, TURN RIGHT INTO N2 AND TURN RIGHT INTO NO NAME ROAD GRAVELL ROAD UP TO GOLELA AN RETURN USING THE SAME ROUTE. 12.26 KZPRERC2763465 - JOZINI TO STANGER FROM JOZINI TAXI RANK TURN LEFT INTO P522, TURN RIGHT INTO N2 STRAIGHT THEN TURN LEFT INTO NO NAME ROAD AND TURN LEFT INTO STANGER UP TO STANGER TAXI RANK AND RETURN WITH PASSENGERS USING THE SAME ROUTE. 12.27 KZPRERC2763514 - JOZINI TO MABIBI FROM JOZINI TAXI RANK TURN RIGHT INTO P532, TURN RIGHT INTO P449 AND TURN LEFT INTO D9, TURN RIGHT INTO 1850 UP TO MABIBI AND RETURN USING THE SAME ROUTE. 12.28 KZPRERC2763563 - JOZINI TO EBUHLENI FROM JOZINI TAXI RANK TURN LEFT INTO P522 TURN LEFT INTO N2 THEN TURN LEFT INTO R618, TURN LEFT INTO D180, TURN RIGHT INTO D240, TURN RIGHT D1812 PICK AND DROP UP TO EBUHLENI AND RETURN USING THE SAME ROUTE. 12.29 KZPRERC2763612 - JOZINI TO MASHAVANE FROM JOZINI TAXI RANK TURN RIGHT INTO P522 GO STRAIGHT UP TO T-JUNCTION THEN TURN LEFT INTO P443, TURN RIGHT INTO P1842 UP TO MASHAVANA PICK AND DROP AND RETURN WITH PASSENGERS USING THE SAME ROUTE.		VYFDELAAN R29, TURN RIGHT R51PAUL KRUGER HOOFWEG TURN LEFT TO BENONI R29 TURN LEFT TO VOORTREKKER STRAIGHT TO BENONI TAXI RANK TURN TO PIANTATION STREET M2, TURN LEFT TO RISSIK TURN RIGHT DEVILLIES TO PARK CITY IN JOHANNESBURG OR TURN LEFT JOE SLOVO, TURN LEFT TO WOLMARNE AND TURN LEFT HARRISSION TO DE VILLIES TO PARK CITY IN JOHANNESBURG AND RETURN WITH PASSENGERS
AGAIN IN PRINCESS MAGOGO UP TO ULUNDI TAXI RANK DROP OFF AND RETURN WITH PASSENGERS USING THE SAME ROUTE. 12.23 KZPRERC2763318 - JOZINI TO NONGOMA FROM JOZINI TAXI RANK TURN LEFT INTO P522, TURN LEFT ON N2 THEN TURN RIGHT INTO R618, TURN RIGHT INTO R66 UP TO NONGOMA TAXI ROPPOOFF AND RETURN WITH PASSENGERS USING THE SAME ROUTE. 12.24 KZPRERC2763367 - JOZINI TO HLABISA FROM JOZINI TAXI RANK TURN LEFT INTO P522, TURN LEFT INTO N2 THEN TURN RIGHT INTO P450 UP TO HLABISA TAXI RANK DROP OFF AND RETURN WITH PASSENGERS USING THE SAME ROUTE. 12.25 KZPRERC2763416 - JOZINI TO GOLELA FROM JOZINI TAXI RANK TURN LEFT INTO P522, TURN RIGHT INTO N2 AND TURN RIGHT INTO NO NAME ROAD GRAVELL ROAD UP TO GOLELA AN RETURN USING THE SAME ROUTE. 12.26 KZPRERC2763465 - JOZINI TO STANGER FROM JOZINI TAXI RANK TURN LEFT INTO P522, TURN RIGHT INTO N2 STRAIGHT THEN TURN LEFT INTO NO NAME ROAD AND TURN LEFT INTO STANGER UP TO STANGER TAXI RANK AND RETURN WITH PASSENGERS USING THE SAME ROUTE. 12.27 KZPRERC2763514 - JOZINI TO MABIBI FROM JOZINI TAXI RANK TURN RIGHT INTO P532, TURN RIGHT INTO P449 AND TURN LEFT INTO D9, TURN RIGHT INTO 1850 UP TO MABIBI AND RETURN USING THE SAME ROUTE. 12.28 KZPRERC2763563 - JOZINI TO EBUHLENI FROM JOZINI TAXI RANK TURN LEFT INTO P522 TURN LEFT INTO N2 THEN TURN LEFT INTO R618, TURN LEFT INTO D180, TURN RIGHT INTO D240, TURN RIGHT D1812 PICK AND DROP UP TO EBUHLENI AND RETURN USING THE SAME ROUTE. 12.29 KZPRERC2763612 - JOZINI TO MASHAVANE FROM JOZINI TAXI RANK TURN RIGHT INTO P522 GO STRAIGHT UP TO T-JUNCTION THEN TURN LEFT INTO P443, TURN RIGHT INTO P1842 UP TO MASHAVANA PICK AND DROP AND RETURN WITH PASSENGERS USING THE SAME ROUTE.	12.22	KZPRERC2763269 - JOZINI TO ULUNDI
FROM JOZINI TAXI RANK TURN LEFT INTO P522, TURN LEFT ON N2 THEN TURN RIGHT INTO R618, TURN RIGHT INTO R66 UP TO NONGOMA TAXI F DROP OFF AND RETURN WITH PASSENGERS USING THE SAME ROUTE. 12.24 KZPRERC2763367 - JOZINI TO HLABISA FROM JOZINI TAXI RANK TURN LEFT INTO P522, TURN LEFT INTO N2 THEN TURN RIGHT INTO P450 UP TO HLABISA TAXI RANK DROP OFF AND RETURN WITH PASSENGERS USING THE SAME ROUTE. 12.25 KZPRERC2763416 - JOZINI TO GOLELA FROM JOZINI TAXI RANK TURN LEFT INTO P522, TURN RIGHT INTO N2 AND TURN RIGHT INTO NO NAME ROAD GRAVELL ROAD UP TO GOLELA AN RETURN USING THE SAME ROUTE. 12.26 KZPRERC2763465 - JOZINI TO STANGER FROM JOZINI TAXI RANK TURN LEFT INTO P522, TURN RIGHT INTO N2 STRAIGHT THEN TURN LEFT INTO NO NAME ROAD AND TURN LEFT INTO STANGER UP TO STANGER TAXI RANK AND RETURN WITH PASSENGERS USING THE SAME ROUTE. 12.27 KZPRERC2763514 - JOZINI TO MABIBI FROM JOZINI TAXI RANK TURN RIGHT INTO P532, TURN RIGHT INTO P449 AND TURN LEFT INTO D9, TURN RIGHT INTO 1850 UP TO MABIBI AND RETURN USING THE SAME ROUTE. 12.28 KZPRERC2763563 - JOZINI TO EBUHLENI FROM JOZINI TAXI RANK TURN BETHEN TO P522 TURN LEFT INTO N2 THEN TURN LEFT INTO R618, TURN LEFT INTO D180, TURN RIGHT INTO D240, TURN RIGHT D1812 PICK AND DROP UP TO EBUHLENI AND RETURN USING THE SAME ROUTE. 12.29 KZPRERC2763612 - JOZINI TO MASHAVANE FROM JOZINI TAXI RANK TURN RIGHT INTO P522 GO STRAIGHT UP TO T-JUNCTION THEN TURN LEFT INTO P443, TURN RIGHT INTO P1842 UP TO MASHAVANA PICK AND DROP AND RETURN WITH PASSENGERS USING THE SAME ROUTE.		FROM JOZINI TAXI RANK TURN LEFT INTO P522 TURN LEFT INTO N2 THEN TURN RIGHT INTO R618, TURN RIGHT INTO R66 STRAIGHT AND TURN RIGHT AGAIN IN PRINCESS MAGOGO UP TO ULUNDI TAXI RANK DROP OFF AND RETURN WITH PASSENGERS USING THE SAME ROUTE.
DROP OFF AND RETURN WITH PASSENGERS USING THE SAME ROUTE. 12.24 KZPRERC2763367 - JOZINI TO HLABISA FROM JOZINI TAXI RANK TURN LEFT INTO P522, TURN LEFT INTO N2 THEN TURN RIGHT INTO P450 UP TO HLABISA TAXI RANK DROP OFF AND RETURN WITH PASSENGERS USING THE SAME ROUTE. 12.25 KZPRERC2763416 - JOZINI TO GOLELA FROM JOZINI TAXI RANK TURN LEFT INTO P522, TURN RIGHT INTO N2 AND TURN RIGHT INTO NO NAME ROAD GRAVELL ROAD UP TO GOLELA AN RETURN USING THE SAME ROUTE. 12.26 KZPRERC2763465 - JOZINI TO STANGER FROM JOZINI TAXI RANK TURN LEFT INTO P522, TURN RIGHT INTO N2 STRAIGHT THEN TURN LEFT INTO NO NAME ROAD AND TURN LEFT INTO STANGER UP TO STANGER TAXI RANK AND RETURN WITH PASSENGERS USING THE SAME ROUTE. 12.27 KZPRERC2763514 - JOZINI TO MABIBI FROM JOZINI TAXI RANK TURN RIGHT INTO P532, TURN RIGHT INTO P449 AND TURN LEFT INTO D9, TURN RIGHT INTO 1850 UP TO MABIBI AND RETURN USING THE SAME ROUTE. 12.28 KZPRERC2763563 - JOZINI TO EBUHLENI FROM JOZINI TAXI RANK TURN LEFT INTO P522 TURN LEFT INTO N2 THEN TURN LEFT INTO R618, TURN LEFT INTO D180, TURN RIGHT INTO D240, TURN RIGHT D1812 PICK AND DROP UP TO EBUHLENI AND RETURN USING THE SAME ROUTE. 12.29 KZPRERC2763612 - JOZINI TO MASHAVANE FROM JOZINI TAXI RANK TURN RIGHT INTO P522 GO STRAIGHT UP TO T-JUNCTION THEN TURN LEFT INTO P443, TURN RIGHT INTO P1842 UP TO MASHAVANA PICK AND DROP AND RETURN WITH PASSENGERS USING THE SAME ROUTE.	12.23	KZPRERC2763318 - JOZINI TO NONGOMA
FROM JOZINI TAXI RANK TURN LEFT INTO P522, TURN LEFT INTO N2 THEN TURN RIGHT INTO P450 UP TO HLABISA TAXI RANK DROP OFF AND RETURN WITH PASSENGERS USING THE SAME ROUTE. 12.25 KZPRERC2763416 - JOZINI TO GOLELA FROM JOZINI TAXI RANK TURN LEFT INTO P522, TURN RIGHT INTO N2 AND TURN RIGHT INTO NO NAME ROAD GRAVELL ROAD UP TO GOLELA AN RETURN USING THE SAME ROUTE. 12.26 KZPRERC2763465 - JOZINI TO STANGER FROM JOZINI TAXI RANK TURN LEFT INTO P522, TURN RIGHT INTO N2 STRAIGHT THEN TURN LEFT INTO NO NAME ROAD AND TURN LEFT INTO STANGER UP TO STANGER TAXI RANK AND RETURN WITH PASSENGERS USING THE SAME ROUTE. 12.27 KZPRERC2763514 - JOZINI TO MABIBI FROM JOZINI TAXI RANK TURN RIGHT INTO P532, TURN RIGHT INTO P449 AND TURN LEFT INTO D9, TURN RIGHT INTO 1850 UP TO MABIBI AND RETURN USING THE SAME ROUTE. 12.28 KZPRERC2763563 - JOZINI TO EBUHLENI FROM JOZINI TAXI RANK TURN LEFT INTO P522 TURN LEFT INTO N2 THEN TURN LEFT INTO R618, TURN LEFT INTO D180, TURN RIGHT INTO D240, TURN RIGHT D1812 PICK AND DROP UP TO EBUHLENI AND RETURN USING THE SAME ROUTE. 12.29 KZPRERC2763612 - JOZINI TO MASHAVANE FROM JOZINI TAXI RANK TURN RIGHT INTO P522 GO STRAIGHT UP TO T-JUNCTION THEN TURN LEFT INTO P443, TURN RIGHT INTO P1842 UP TO MASHAVANA PICK AND DROP AND RETURN WITH PASSENGERS USING THE SAME ROUTE.		FROM JOZINI TAXI RANK TURN LEFT INTO P522, TURN LEFT ON N2 THEN TURN RIGHT INTO R618, TURN RIGHT INTO R66 UP TO NONGOMA TAXI RANK DROP OFF AND RETURN WITH PASSENGERS USING THE SAME ROUTE.
RETURN WITH PASSENGERS USING THE SAME ROUTE. 12.25 KZPRERC2763416 - JOZINI TO GOLELA FROM JOZINI TAXI RANK TURN LEFT INTO P522, TURN RIGHT INTO N2 AND TURN RIGHT INTO NO NAME ROAD GRAVELL ROAD UP TO GOLELA AN RETURN USING THE SAME ROUTE. 12.26 KZPRERC2763465 - JOZINI TO STANGER FROM JOZINI TAXI RANK TURN LEFT INTO P522, TURN RIGHT INTO N2 STRAIGHT THEN TURN LEFT INTO NO NAME ROAD AND TURN LEFT INTO STANGER UP TO STANGER TAXI RANK AND RETURN WITH PASSENGERS USING THE SAME ROUTE. 12.27 KZPRERC2763514 - JOZINI TO MABIBI FROM JOZINI TAXI RANK TURN RIGHT INTO P532, TURN RIGHT INTO P449 AND TURN LEFT INTO D9, TURN RIGHT INTO 1850 UP TO MABIBI AND RETURN USING THE SAME ROUTE. 12.28 KZPRERC2763563 - JOZINI TO EBUHLENI FROM JOZINI TAXI RANK TURN LEFT INTO P522 TURN LEFT INTO N2 THEN TURN LEFT INTO R618, TURN LEFT INTO D180, TURN RIGHT INTO D240, TURN RIGHT D1812 PICK AND DROP UP TO EBUHLENI AND RETURN USING THE SAME ROUTE. 12.29 KZPRERC2763612 - JOZINI TO MASHAVANE FROM JOZINI TAXI RANK TURN RIGHT INTO P522 GO STRAIGHT UP TO T-JUNCTION THEN TURN LEFT INTO P443, TURN RIGHT INTO P1842 UP TO MASHAVANA PICK AND DROP AND RETURN WITH PASSENGERS USING THE SAME ROUTE.	12.24	KZPRERC2763367 - JOZINI TO HLABISA
FROM JOZINI TAXI RANK TURN LEFT INTO P522, TURN RIGHT INTO N2 AND TURN RIGHT INTO NO NAME ROAD GRAVELL ROAD UP TO GOLELA AN RETURN USING THE SAME ROUTE. 12.26 KZPRERC2763465 - JOZINI TO STANGER FROM JOZINI TAXI RANK TURN LEFT INTO P522, TURN RIGHT INTO N2 STRAIGHT THEN TURN LEFT INTO NO NAME ROAD AND TURN LEFT INTO STANGER UP TO STANGER TAXI RANK AND RETURN WITH PASSENGERS USING THE SAME ROUTE. 12.27 KZPRERC2763514 - JOZINI TO MABIBI FROM JOZINI TAXI RANK TURN RIGHT INTO P532, TURN RIGHT INTO P449 AND TURN LEFT INTO D9, TURN RIGHT INTO 1850 UP TO MABIBI AND RETURN USING THE SAME ROUTE. 12.28 KZPRERC2763563 - JOZINI TO EBUHLENI FROM JOZINI TAXI RANK TURN LEFT INTO P522 TURN LEFT INTO N2 THEN TURN LEFT INTO R618, TURN LEFT INTO D180, TURN RIGHT INTO D240, TURN RIGHT D1812 PICK AND DROP UP TO EBUHLENI AND RETURN USING THE SAME ROUTE. 12.29 KZPRERC2763612 - JOZINI TO MASHAVANE FROM JOZINI TAXI RANK TURN RIGHT INTO P522 GO STRAIGHT UP TO T-JUNCTION THEN TURN LEFT INTO P443, TURN RIGHT INTO P1842 UP TO MASHAVANA PICK AND DROP AND RETURN WITH PASSENGERS USING THE SAME ROUTE.		
RETURN USING THE SAME ROUTE. 12.26 KZPRERC2763465 - JOZINI TO STANGER FROM JOZINI TAXI RANK TURN LEFT INTO P522, TURN RIGHT INTO N2 STRAIGHT THEN TURN LEFT INTO NO NAME ROAD AND TURN LEFT INTO STANGER UP TO STANGER TAXI RANK AND RETURN WITH PASSENGERS USING THE SAME ROUTE. 12.27 KZPRERC2763514 - JOZINI TO MABIBI FROM JOZINI TAXI RANK TURN RIGHT INTO P532, TURN RIGHT INTO P449 AND TURN LEFT INTO D9, TURN RIGHT INTO 1850 UP TO MABIBI AND RETURN USING THE SAME ROUTE. 12.28 KZPRERC2763563 - JOZINI TO EBUHLENI FROM JOZINI TAXI RANK TURN LEFT INTO P522 TURN LEFT INTO N2 THEN TURN LEFT INTO R618, TURN LEFT INTO D180, TURN RIGHT INTO D240, TURN RIGHT D1812 PICK AND DROP UP TO EBUHLENI AND RETURN USING THE SAME ROUTE. 12.29 KZPRERC2763612 - JOZINI TO MASHAVANE FROM JOZINI TAXI RANK TURN RIGHT INTO P522 GO STRAIGHT UP TO T-JUNCTION THEN TURN LEFT INTO P443, TURN RIGHT INTO P1842 UP TO MASHAVANA PICK AND DROP AND RETURN WITH PASSENGERS USING THE SAME ROUTE.	12.25	KZPRERC2763416 - JOZINI TO GOLELA
FROM JOZINI TAXI RANK TURN LEFT INTO P522, TURN RIGHT INTO N2 STRAIGHT THEN TURN LEFT INTO NO NAME ROAD AND TURN LEFT INTO STANGER UP TO STANGER TAXI RANK AND RETURN WITH PASSENGERS USING THE SAME ROUTE. 12.27 KZPRERC2763514 - JOZINI TO MABIBI FROM JOZINI TAXI RANK TURN RIGHT INTO P532, TURN RIGHT INTO P449 AND TURN LEFT INTO D9, TURN RIGHT INTO 1850 UP TO MABIBI AND RETURN USING THE SAME ROUTE. 12.28 KZPRERC2763563 - JOZINI TO EBUHLENI FROM JOZINI TAXI RANK TURN LEFT INTO P522 TURN LEFT INTO N2 THEN TURN LEFT INTO R618, TURN LEFT INTO D180, TURN RIGHT INTO D240, TURN RIGHT D1812 PICK AND DROP UP TO EBUHLENI AND RETURN USING THE SAME ROUTE. 12.29 KZPRERC2763612 - JOZINI TO MASHAVANE FROM JOZINI TAXI RANK TURN RIGHT INTO P522 GO STRAIGHT UP TO T-JUNCTION THEN TURN LEFT INTO P443, TURN RIGHT INTO P1842 UP TO MASHAVANA PICK AND DROP AND RETURN WITH PASSENGERS USING THE SAME ROUTE.		FROM JOZINI TAXI RANK TURN LEFT INTO P522, TURN RIGHT INTO N2 AND TURN RIGHT INTO NO NAME ROAD GRAVELL ROAD UP TO GOLELA AND RETURN USING THE SAME ROUTE.
STANGER UP TO STANGER TAXI RANK AND RETURN WITH PASSENGERS USING THE SAME ROUTE. 12.27 KZPRERC2763514 - JOZINI TO MABIBI FROM JOZINI TAXI RANK TURN RIGHT INTO P532, TURN RIGHT INTO P449 AND TURN LEFT INTO D9, TURN RIGHT INTO 1850 UP TO MABIBI AND RETURN USING THE SAME ROUTE. 12.28 KZPRERC2763563 - JOZINI TO EBUHLENI FROM JOZINI TAXI RANK TURN LEFT INTO P522 TURN LEFT INTO N2 THEN TURN LEFT INTO R618, TURN LEFT INTO D180, TURN RIGHT INTO D240, TURN RIGHT D1812 PICK AND DROP UP TO EBUHLENI AND RETURN USING THE SAME ROUTE. 12.29 KZPRERC2763612 - JOZINI TO MASHAVANE FROM JOZINI TAXI RANK TURN RIGHT INTO P522 GO STRAIGHT UP TO T-JUNCTION THEN TURN LEFT INTO P443, TURN RIGHT INTO P1842 UP TO MASHAVANA PICK AND DROP AND RETURN WITH PASSENGERS USING THE SAME ROUTE.	12.26	KZPRERC2763465 - JOZINI TO STANGER
 12.27 KZPRERC2763514 - JOZINI TO MABIBI FROM JOZINI TAXI RANK TURN RIGHT INTO P532, TURN RIGHT INTO P449 AND TURN LEFT INTO D9, TURN RIGHT INTO 1850 UP TO MABIBI AND RETURN USING THE SAME ROUTE. 12.28 KZPRERC2763563 - JOZINI TO EBUHLENI FROM JOZINI TAXI RANK TURN LEFT INTO P522 TURN LEFT INTO N2 THEN TURN LEFT INTO R618, TURN LEFT INTO D180, TURN RIGHT INTO D240, TURN RIGHT D1812 PICK AND DROP UP TO EBUHLENI AND RETURN USING THE SAME ROUTE. 12.29 KZPRERC2763612 - JOZINI TO MASHAVANE FROM JOZINI TAXI RANK TURN RIGHT INTO P522 GO STRAIGHT UP TO T-JUNCTION THEN TURN LEFT INTO P443, TURN RIGHT INTO P1842 UP TO MASHAVANA PICK AND DROP AND RETURN WITH PASSENGERS USING THE SAME ROUTE. 		
RETURN USING THE SAME ROUTE. 12.28 KZPRERC2763563 - JOZINI TO EBUHLENI FROM JOZINI TAXI RANK TURN LEFT INTO P522 TURN LEFT INTO N2 THEN TURN LEFT INTO R618, TURN LEFT INTO D180, TURN RIGHT INTO D240, TURN RIGHT D1812 PICK AND DROP UP TO EBUHLENI AND RETURN USING THE SAME ROUTE. 12.29 KZPRERC2763612 - JOZINI TO MASHAVANE FROM JOZINI TAXI RANK TURN RIGHT INTO P522 GO STRAIGHT UP TO T-JUNCTION THEN TURN LEFT INTO P443, TURN RIGHT INTO P1842 UP TO MASHAVANA PICK AND DROP AND RETURN WITH PASSENGERS USING THE SAME ROUTE.	12.27	
 12.28 KZPRERC2763563 - JOZINI TO EBUHLENI FROM JOZINI TAXI RANK TURN LEFT INTO P522 TURN LEFT INTO N2 THEN TURN LEFT INTO R618, TURN LEFT INTO D180, TURN RIGHT INTO D240, TURN RIGHT D1812 PICK AND DROP UP TO EBUHLENI AND RETURN USING THE SAME ROUTE. 12.29 KZPRERC2763612 - JOZINI TO MASHAVANE FROM JOZINI TAXI RANK TURN RIGHT INTO P522 GO STRAIGHT UP TO T-JUNCTION THEN TURN LEFT INTO P443, TURN RIGHT INTO P1842 UP TO MASHAVANA PICK AND DROP AND RETURN WITH PASSENGERS USING THE SAME ROUTE. 		
TURN RIGHT D1812 PICK AND DROP UP TO EBUHLENI AND RETURN USING THE SAME ROUTE. 12.29 KZPRERC2763612 - JOZINI TO MASHAVANE FROM JOZINI TAXI RANK TURN RIGHT INTO P522 GO STRAIGHT UP TO T-JUNCTION THEN TURN LEFT INTO P443, TURN RIGHT INTO P1842 UP TO MASHAVANA PICK AND DROP AND RETURN WITH PASSENGERS USING THE SAME ROUTE.	12.28	
FROM JOZINI TAXI RANK TURN RIGHT INTO P522 GO STRAIGHT UP TO T-JUNCTION THEN TURN LEFT INTO P443, TURN RIGHT INTO P1842 UP TO MASHAVANA PICK AND DROP AND RETURN WITH PASSENGERS USING THE SAME ROUTE.		FROM JOZINI TAXI RANK TURN LEFT INTO P522 TURN LEFT INTO N2 THEN TURN LEFT INTO R618, TURN LEFT INTO D180, TURN RIGHT INTO D240, TURN RIGHT D1812 PICK AND DROP UP TO EBUHLENI AND RETURN USING THE SAME ROUTE.
MASHAVANA PICK AND DROP AND RETURN WITH PASSENGERS USING THE SAME ROUTE.	12.29	KZPRERC2763612 - JOZINI TO MASHAVANE
12.30 KZPRERC2763661 - JOZINI TO MANGQUNGUBEZANA		
	12.30	KZPRERC2763661 - JOZINI TO MANGQUNGUBEZANA
FROM JOZINI TAXI RANK TURN LEFT INTO P522, TURN LEFT INTO N2 THEN TURN LEFT INTO KING FISH, TURN RIGHT INTO P2/8 AND THEN TURN INTO D1887 UP TO MANGQUNGUBEZANA PICK AND DROP AND RETURN USING THE SAME ROUTE WITH PASSENGERS.		FROM JOZINI TAXI RANK TURN LEFT INTO P522, TURN LEFT INTO N2 THEN TURN LEFT INTO KING FISH, TURN RIGHT INTO P2/8 AND THEN TURN LEFT INTO D1887 UP TO MANGQUNGUBEZANA PICK AND DROP AND RETURN USING THE SAME ROUTE WITH PASSENGERS.
12.31 KZPRERC2763710 - JOZINI TO BIVA KLEBE	12.31	KZPRERC2763710 - JOZINI TO BIVA KLEBE
FROM JOZINI TAXI RANK TURN RIGHT INTO P522, TURN RIGHT INTO P449 THEN TURN LEFT INTO D9, TURN RIGHT INTO D21 AND GO STRAIGHT U BIZA PICK AND DROP AND RETURN USING THE SAME ROUTE.		FROM JOZINI TAXI RANK TURN RIGHT INTO P522, TURN RIGHT INTO P449 THEN TURN LEFT INTO D9, TURN RIGHT INTO D21 AND GO STRAIGHT UP TO BIZA PICK AND DROP AND RETURN USING THE SAME ROUTE.
12.32 KZPRERC2763759 - JOZINI TO MANABA	12.32	KZPRERC2763759 - JOZINI TO MANABA
FROM JOZINI TAXI RANK TURN RIGHT INTO P522 TURN RIGHT INTO P449 THEN TURN LEFT INTO D9, TURN RIGHT INTO D1850 TURN RIGHT INTO D UP TO MANABA PICK AND DROP AND RETURN USING THE SAME ROUTE AND RETURN WITH PASSENGERS.		FROM JOZINI TAXI RANK TURN RIGHT INTO P522 TURN RIGHT INTO P449 THEN TURN LEFT INTO D9, TURN RIGHT INTO D1850 TURN RIGHT INTO D1882 UP TO MANABA PICK AND DROP AND RETURN USING THE SAME ROUTE AND RETURN WITH PASSENGERS.



LGKZNG12-2019-JUN REGION: ALL

12.33	KZPRERC2763808 - JOZINI TO MKHONJENI
	FROM JOZINI TAXI RANK TURN RIGHT INTO P522, TURN RIGHT INTO P449 THEN TURN LEFT INTO D9 STRAIGHT UP TO MKHONJANENI PICK AND DROP AND RETURN BACK WITH PASSENGERS.
12.34	KZPRERC2763857 - JOZINI TO GERMISTON
	FROM JOZINI TAXI RANK TURN LEFT INTO P522 TURN RIGHT INTO N2 PASS PONGOLA, PIET RETIEF, ERMELO JOIN N17 TURN RIGHT INTO R29 PASS BETHAL TRICHARD, KINROSS, LEANDRA JOIN R51 PAUL KRUGER HOUFWEG, TURN LEFT INTO R21 VOORTREKKER PASS BENONI TURN LEFT INTO R21 UP TO GERMISTONE TAXI RANK AND RETURN USING THE SAME ROUTE WITH PASSENGERS.
12.35	KZPRERC2763906 - JOZINI TO NQUTSHINI
	FROM JOZINI TAXI RANK TURN LEFT INTO P522, TURN RIGHT INTO N2 TURN LEFT INTO ZULUNYANA THEN LEFT INTO R22, TURN RIGHT INTO D675 UP TO NQUTSHINI PICK AND DROP AND RETURN USING THE SAME ROUTE.
12.36	KZPRERC2763955 - JOZINI TO VRYHEID
	FROM JOZINI TAXI RANK TURN LEFT INTO P522, TURN RIGHT INTO N2, TURN LEFT INTO R69, TURN LEFT INTO R66 THEN TURN RIGHT AT TOTAL GARAGE UP TO VRYHEID TAXI RANK DROP OFF AND RETURN BACK WITH PASSENGERS USING THE SAME ROUTE.
12.37	KZPRERC2764004 - JOZINI TO DURBAN
	FROM JOZINI TAXI RANK TURN LEFT INTO P522, TURN LEFT INTO N2 PASS MKHUZE, HLUHLUWE, MTUBATUBA, RICHARDS BAY TURN RIGHT TO EMPANGENI, MTHUNZINI, GINGINDLOVU, STANGER, UMHLALI, SHAKASKRAAL, TONGAAT, VERULAM, MOUNT EDGECOMBE, AVOCA TO DURBAN AND RETURN WITH PASSENGERS USING THE SAME ROUTE.
12.38	KZPRERC2764053 - JOZINI TO KLERKDORP
	FROM JOZINI TAXI RANK TURN LEFT INTO P522, TURN RIGHT INTO N2 STRAIGHT TO PONGOLA, PIET RETIEF, ERMELO TURN RIGHT TO R23, TURN LEFT TO R21, TURN RIGHT TO R11, TURN LEFT TO MURRAY STREET, R29 TO BETHAL TURN LEFT TO R29 TRIOCHARD, KINROSE ALEXANDRA TURN LEFT TO R50, TURN RIGHT TO N17, TURN LEFT N3 TURN LEFT TO N12, TURN LEFT TO UNDERSON DROP OFF AND RETURN WITH PASSENGERS USING THE SAME ROUTE.
12.39	KZPRERC2764102 - JOZINI TO WELKOM
	FROM JOZINI TAXI RANK TURN LEFT INTO P522 TURN RIGHT INTO N2 STRAIGHT INTO PONGOLA, PIET RETIEF TURN RIGHT TO R23, TURN LEFT R21 THEN TURN RIGHT R11, TURN LEFT TO MURRAY STREET R29 TO BETHAL, TRICHARD, KINROSS, ALENDRA, DEVON, SPRING N17 TURN LEFT TO N3 THEN TURN LEFT TO N12 CALTONVILLE, POTCHEFSTROOM TO WELKOM TAXI RANK DROP OFF AND RETURN WITH PASSENGERS USING THE SAME ROUTE.
12.40	KZPRERC2764151 - JOZINI TO NDONSA
	FROM JOZINI TAXI RANK TURN RIGHT INTO P522 TURN RIGHT TO P449 PICK AND DROP AND RETURN USING THE SAME ROUTE PICK AND DROP.
12.41	KZPRERC2764200 - JOZINI TO MABUYAKHULU
	FROM JOZINI TAXI RANK TURN RIGHT INTO P522 TURN LEFT TO P443 TO MABUYAKHULU PICK AND DROP AND RETURN ON THE SAME ROUTE.
12.42	KZPRERC2764249 - JOZINI TO EKUKHANYENI
	FROM JOZINI TAXI RANK TURN RIGHT INTO P522, TURN LEFT INTO P443 STRAIGHT UP TO BHAMBANANA TURN RIGHT TO D1842 PICK AND DROP AND RETURN ON THE SAME ROUTE.
12.43	KZPRERC2764298 - JOZINI TO EMANYISENI
	FROM JOZINI TAXI RANK TURN RIGHT INTO P522 TURN LEFT INTO P443 TO D1841 MANYISENI CLINIC AND RETURN WITH THE SAME ROUTE PICK AND DROP.
12.44	KZPRERC2764347 - JOZINI TO BHAMBANANI
	FROM JOZINI TAXI RANK TURN RIGHT INTO P522 STRAIGHT TURN LEFT INTO P443 BHAMBANANI THEN RIGHT INTO D2375 UP TO BHAMBANANI PICK AND DROP AND RETURN WITH PASSENGERS USING THE SAME ROUTE.
12.45	KZPRERC2764396 - JOZINI TO JOZINI MALL
	FROM JOZINI TAXI RANK TURN RIGHT INTO P522 THEN TURN RIGHT ON THE T-JUNCTION STRAIGHT UP TO JOZINI MALL TAXI RANK PICK AND DROP AND RETURN USING THE SAME ROUTE.
12.46	KZPRERC2764445 - JOZINI TO MBOZA
	FROM JOZINI TAXI RANK TURN RIGHT INTO P522 TURN RIGHT INTO JOZINI MALL ROAD PASS MALL, TURN LEFT INTO P1834 STRAIGHT PASS MJINDI FARM GO STRAIGHT UP TO MBOZA PICK AND DROP AND RETURN USING THE SAME ROUTE.
12.47	KZPRERC2764494 - JOZINI TO MSIYANE
	FROM JOZINI TAXI RANK TURN RIGHT INTO P522 STRAIGHT THEN TURN LEFT INTO D850 UP TO MSIYANE PICK AND DROP AND RETURN WITH PASSENGERS USING THE SAME ROUTE.



LGKZNG12-2019-JUN

REGION: ALL

	SALVE	Province of KwaZulu-Natal		HEGION: ALL
1)	Application Nun	nber: APP0099978	2)	Gazette Number: LGKZNG12-2019-JUN
3)	Applicant: NN N ID NO. 52021457 Association: ES		4)	Applicant Address: PO BOX 2398 ESIKHAWINI 3887
5)	Existing Licence ID NO. NOT APP	e Holder: NOT APPLICABLE LICABLE	6)	Existing Licence Holder Address: NOT APPLICABLE
7)	Type of applicat	ion: NEW OPERATING LICENCE	8)	Operating Licence Number: LKNKZN018218
9)	Vehicle Type: M	INIBUS	10)	1 X 14 (SEATED) + 0 (STANDING)
11)	Region: UTHUN	GULU	,	
12.1	2207YW2207W30	00050647 - ESIKHAWINI TO RICHARDSBAY		
	DOWN THE B10		HN ROSS PA	MDLEBE MPUMA (EAST), INTO MELONI (P106). CARRY STRAIGHT RKWAY), TURN LEFT WEST CENTRAL ARTERIAL CARRY STRAIGHT /, RETURN ALONG THE SAME ROUTE.
12.2	2207YW2207W30	00050648 - ESIKHAWINI TO RICHARDS BAY VIA ALTON		
	2. DEPART ESIKHAWINI RANK, LEFT INTO MTHOMBONI ROAD, RIGHT INTO MDLEBE MPUMA (EAST), INTO MELONI (P106), CARRY ON STRAIGHT DOWN THE B10 (P106), PAST MADLANKALA, TURN RIGHT INTO R34 (JOHN ROSS PARKWAY), TURN RIGHT INTO ALUMINA ALLEE, 100 METRES AWAY FROM THE ROAD, OFF LOADING AT BUS STOP (MARINGINI), RETURN. STRAIGHT ACROSS ALUMINA ALLEE, OFF LOADING AT AMALGAMATED, ENGINE GARAGE, IKHWEZI DEPORT BELL, SHELL GARAGE, ZCBF, DOLLAR DRIVE, TURN RIGHT AND LEFT INTO BULLION BOULEVARD AND TURN LEFT INTO TAXI RANK RICHARDSBAY, AND RETURN ALONG THE SAME ROUTE.			
12.3		0050650 - ESIKHAWINI TO EMPANGENI RAIL		
	DEPART ESIKHAWINI RANK, TURN LEFT INTO MTHOMBONI ROAD, CARRY STRAIGHT INTO D1567, TURN RIGHT INTO N2 (FREEWAY), TURN LEFT INTO R34 (JOHN ROSS PARKWAY), STRAIGHT INTO TANNER ROAD, OFF LOADING AT KENTUCKY, POST OFFICE, EMRICMOTORS AND TURN LEFT INTO B RANK, OFF LOADING THEN TURN INTO MAIN ROAD, TURN LEFT AND RIGHT GRANTHAM HIGHWAY, BACK INTO R34, TURN RIGHT INTO MAXWELL STREET, THEN LEFT INTO LOT 63 TAXI RANK, TURN RIGHT INTO N2 (NGOYA X ROADS) STRAIGHT TO EMPANGNI CIRCLE, LEFT INTO TANNER ROAD, THEN RIGHT INTO B-RANK, TURN RIGHT INTO TANNER ROAD, TURN LEFT INTO R34, RIGHT INTO MAXWELL STREET, LEFT INTO LOT 63, TAXI RANK EMPANGENI AND RETURN ALONG THE SAME ROUTE.			
12.4	2207YW2207XJ0	0050654 - ESIKHAWINI TO EMPANGENI LOT 63		
	DEPART ESIKHAWINI RANK, TURN LEFT INTO MTHOMBONI ROAD, STRAIGHT INTO D1567, TURN RIGHT INTO N2, LEFT INTO R34 (JOHN ROSS PARKWAY), STRAIGHT INTO MAIN ROAD, OFF LOADING AT SPEEDY, TURN LEFT INTO PRESIDENT SWART AVENUE, OFF LOADING AT CENTRAL PARK, TOTAL GARAGE, TURN RIGHT INTO MAXWELL STREET, THEN LEFT INTO LOT 63 TAXI RANK EMPANGENI AND RETURN ALONG THE SAME ROUTE.			
12.5	2207YW2207W30	00050655 - ESIKHAWINI (MPEMBENI) TO RICHARDS BAY	′	
	DEPART ESIKHAWINI TAXI RANK, TURN RIGHT INTO MTHOMBONI ROAD, CARRY STRAIGHT ACROSS MDLEBE MPUMA ROBOTS ALONG D887 TO MPEMBENI (LEXON TEA ROOM), TURN BACK ALONG D887, STRAIGHT DOWN THE B10 (P106), PAST MADLANKALA, TURN RIGHT INTO R34 (JOHN ROSS PARKWAY), TURN LEFT INTO WEST CENTRAL ARTERIAL, CARRY STRAIGHT TO BULLION BOULEVARD, THEN LEFT INTO TAXI CITY RANK RICHARDSBAY, ALONG THE SAME ROUTE.			
12.6	2207YW2207XJ0	0050657 - ESIKHAWINI (PORT DUNFORD) TO EMPANGE	NI	
	STRAIGHT TO M MADLANKAL, TU MOTORS, LEFT I	ASONGO X ROADS, TURN LEFT INTO MDLEBE MPUMA, RN LEFT INTO R34 (JOHN ROSS PARKWAY), TURN LEF	RIGHT INTO T INTO TANN T INTO GRAN	OOM AND TURN BACK ALONG D537, TURN LEFT INTO D1597, MELONI (P106), CARRY STRAIGHT DOWNTHE B10 (P106), PAST IER ROAD, OFFLOADING AT KENTUCKY, POST OFFICE, EMRIC ITAM HIGHWAY, TURN RIGHT INTO MAXWELL STREET, THEN LEFT
12.7	2207YW21004R1	0050659 - ESIKHAWINI TO DURBAN		

DEPART ESIKHAWINI RANK, CARRY STRAIGHT INTO D1567, TURN LEFT INTO N2 FREEWAY, CARRY ON STRAIGHT AND TURN RIGHT INTO ARGYLE ROAD, TURN LEFT INTO UMGENI ROAD, TURN RIGHT INTO LEOPOLD STREET, OFF LOADING AT DURBAN STATION, CARRY STRAIGHT TO MARKET STREET, OFF LOADING AT BEREA NEW MARKET DURBAN, RETURN ALONG THE SAME ROUTE.



LGKZNG12-2019-JUN REGION: ALL

12.8 2207YW2207YW00050661 - 1.PASSENGERS MAY BE PICKED UP AND/OR SET DOWN ONLY AT DESIGNATED

TAXI RANK OR TAXI STOP, WHICH SHALL EXCLUDE BUS STOPS.

2.ENTRY OR RANKING ON PRIVATE PROPERTY IS NOT PERMITTED WITHOUT WRITTEN PERMISSION OF THE LANDLORD, A COPY OF WHICH MUST BE SUPPLIED TO THE BOARD.

SUPPLIED TO THE BOARD.

3.WITHOUT HAVING ENTERED INTO AN AGREEMENT WITH OTHER OPERATORS

ON A COMMON ROUTE, AS CONTEMPLATED BY SECTION 88(2)(B) OF ACT

22 OF 2000, THE PICKING UP OR SETTING DOWN OF PASSENGERS ON

SUCH ROUTE IS NOT PERMITTED. A COPY OF SUCH AGREEMENT MUST BE

SUPPLIED TO THE BOARD.

SUPPLIED TO THE BOARD.

4.AT RANKS, WHETHER ON – STREET OR OFF – STREET, ONLY THE TAXIS
THAT CAN BE ACCOMODATED IN THE DEMARCATED AREA MAY OCCUPY THE
RANK, EXCESS VEHICLES MUST HOLD ELSEWHERE AT DESIGNATED
HOLDING AREAS.

5.RANK PERMITS OR LETTERS OF AUTHORITY MUST BE PRODUCED IN RESPECT OF ALL RANKS IN MUNICIPAL AREAS, IN PARTICULAR MAJOR TOWNS AND CITIES AND IN PARTICULAR INTER-PROVINCIAL DESTINATIONS.

DESTINATIONS.

6. THE ALLOCATION OF ANY ROUTE OR PORTION OF A ROUTE IS SUBJECT TO THE CONDITION THAT IT HAS BEEN APPROVED AND ALLOCATED IN GOOD FAITH AND THAT SUCH ROUTE WILL BE INVALID SHOULD IT TRANSPIRE THAT THE ROUTE OR PORTION THEREOF WILL, OR HAS CAUSED CONFLICT DUE TO IT HAVING BEEN APPROVED BASED ON INCORRECT OR FALSE INFORMATION SUPPLIED TO THE BOARD OR AS A RESULT OF AN ERROR. IN SUCH INSTANCE THE OPERATING LICENCE MUST BE RETURNED TO THE BOARD FOR CORRECTION.

7. THE VEHICLE MUST BE COVERED BY MOTOR VEHICLE INSURANCE AS WELL AS PERSONAL LIABILITY INSURANCE



LGKZNG12-2019-JUN

REGION: ALL

1)	Application	Number:	APP0104577
----	-------------	---------	------------

3) Applicant: WV SHANGE ID NO. 6312045783084

ID NO. 6312045783084 Association: MLABA & MKHIZWANE TAXI ASSOCIATION

5) Existing Licence Holder: NOT APPLICABLE

ID NO. NOT APPLICABLE

7) Type of application: NEW OPERATING LICENCE

9) Vehicle Type: MINIBUS

11) Region: DURBAN WEST

1) Annlicant Address:

Gazette Number: LGKZNG12-2019-JUN

4) Applicant Address: PO BOX 3425 CATO RIDGE 3680

6) Existing Licence Holder Address: NOT APPLICABLE

8) Operating Licence Number: NOTAVAILABLE

10) 1 X 15 (SEATED) + 0 (STANDING)

12.1 2206RK2206RK00050297 - NO 9 TAXI RANK TO PINETOWN.

FROM TAXI RANK ON D1002, TURN RIGHT D1002 BECOMING D1004, TURN LEFT R103 PASS BOTHAS HILL, HILLCREST, TURN LEFT M13, PASS GILLITS, MAYTIME STORES, FIELDS HILL, TURN LEFT OLD MAIN ROAD, TURN RIGHT ANDERSON ROAD, TURN LEFT STANFIELD LANE TURN HILL STREET TAXI RANK AND RETURN TO NO. 9 ON THE SAME ROUTE.

2)

12.2 2206RK2206RK00050298 - NO 9 TAXI RANK TO PINETOWN

FROM TAXI RANK ON D1002, TURN LEFT D1002, TURN LEFT P423, TURN LEFT EDDY HAGEN DRIVE, TURN AROUND AT CATO RIDGE ABATTOIR, PROCEED ON EDDY HAGEN DRIVE, TURN LEFT P1-3 TURN RIGHT P245, TURN RIGHT P385, TURN LEFT N3, TURN LEFT OLD MAIN ROAD, TURN RIGHT ANDERSON ROAD, TURN LEFT STANFIELD LANE, TURN RIGHT HILL STREET TAXI RANK AND RETURN TO NO. 9 ON THE SAME ROUTE.



LGKZNG12-2019-JUN

REGION: ALL

Application Number: APP0104584 1)

3) Applicant: SB SIBISI

ID NO. 6904046225089
Association: MLABA & MKHIZWANE TAXI ASSOCIATION

Existing Licence Holder: NOT APPLICABLE **ID NO.** NOT APPLICABLE 5)

Type of application: NEW OPERATING LICENCE

Vehicle Type: MINIBUS

Region: DURBAN WEST

Gazette Number: LGKZNG12-2019-JUN 2)

4) **Applicant Address:** P O BOX 160 CAMPERDOWN KWA-ZULU NATAL

Existing Licence Holder Address: NOT APPLICABLE

Operating Licence Number: NOTAVAILABLE 8)

10) 1 X 15 (SEATED) + 0 (STANDING)

2206RK2206RK00050297 - NO 9 TAXI RANK TO PINETOWN.

FROM TAXI RANK ON D1002, TURN RIGHT D1002 BECOMING D1004, TURN LEFT R103 PASS BOTHAS HILL, HILLCREST, TURN LEFT M13, PASS GILLITS, MAYTIME STORES, FIELDS HILL, TURN LEFT OLD MAIN ROAD, TURN RIGHT ANDERSON ROAD, TURN LEFT STANFIELD LANE TURN HILL STREET TAXI RANK AND RETURN TO NO. 9 ON THE SAME ROUTE.

12.2 2206RK2206RK00050298 - NO 9 TAXI RANK TO PINETOWN

FROM TAXI RANK ON D1002, TURN LEFT D1002, TURN LEFT P423, TURN LEFT EDDY HAGEN DRIVE, TURN AROUND AT CATO RIDGE ABATTOIR, PROCEED ON EDDY HAGEN DRIVE, TURN LEFT P1-3 TURN RIGHT P245, TURN RIGHT P385, TURN LEFT N3, TURN LEFT OLD MAIN ROAD, TURN RIGHT ANDERSON ROAD, TURN LEFT STANFIELD LANE, TURN RIGHT HILL STREET TAXI RANK AND RETURN TO NO. 9 ON THE SAME ROUTE.

2)

4)



GAZETTE

LGKZNG12-2019-JUN

REGION: ALL

Gazette Number: LGKZNG12-2019-JUN

1) Application Number: APP0105964

3) Applicant: EA GUMEDE ID NO. 4907020625085

Association: MTUBATUBA TAXI OWNERS L&L DISTANCE ASS.

5) Existing Licence Holder: MA GUMEDE

ID NO. 4805055243081

6) Existing Licence Holder Address:

P.O BOX 1596 MTUBATUBA KWA-ZULU NATAL

Applicant Address:

PO BOX 1596

MTUBATUBA 3935

8) Operating Licence Number: LGKZN0603000112

10) 1 X 15 (SEATED) + 0 (STANDING)

7) Type of application: DECEASED TRANSFER

9) Vehicle Type: MINIBUS11) Region: UMKHANYAKUDE

12.1 22074422077Z10146175 - 29. MTUBATUBA TAXI RANK TO MKHUZE TAXI RANK.

FROM APPROVED TAXI RANK IN MTUBATUBA TO APPROVED TAXI RANK IN MKHUZE TURN INTO JOHN ROSS HIGHWAY JOIN P237 ROAD AND JOIN P235-1 STRAIGHT TO N2 ROAD THEN TURN RIGHT ON THE ROAD P234. PROCEED STRAIGHT TO MKHUZE TAXI RANK AND RETURN

12.2 22074422074400146171 - MTUBATUBA TO KWANGWANASE

FROM MTUBATUBA TAXI RANK STRAIGHT TO JOHN ROSS HIGHWAY JOIN P237 ROAD AND JOIN P235 - 1 STRAIGHT TO N2 ROAD PROCEED STRAIGHT IN N2 ROAD THEN TURN RIGHT ON ROAD P522-1 VIA JOZINI PROCEED STRAIGHT ON N2 ROAD THEN TURN RIGHT ON ROAD P522-1 VIA BHAMBANANA, SIKHEMELELE, PHELANDABA DIRECT TO MANGUZI TAXI RANK AND RETURN.

12.3 22074422074400146173 - MTUBATUBA TO MBAZWANA.

FROM MTUBATUBA TAXI RANK STRAIGHT TO JOHN ROSS HIGHWAY JOIN P237 ROAD AND JOIN P 235-1 STRAIGHT TO N2 ROAD AND TURN RIGHT PROCEED STRAIGHT AND JOIN P453 VIA HLUHLUWE PROCEED TO JOIN ROAD P2-8 AND TURN LEFT THEN TURN RIGHT TO JOIN ROAD P466-1 PROCEED STRAIGHT VIA LOWER MKHUZE AND PROCEED STRAIGHT TO P466-2 ROAD PROCEED STRAIGHT TO MBAZWANE TAXI RANK AND RETURN.

12.4 2207442207XJ10053397 - MTUBATUBA TO EMPANGENI.

3. FROM APPROVED TAXI RANK IN MTUBATUBA, TURN LEFT ON INYATHI ROAD, TURN LEFT ON RIVERVIEW ROAD, TURN RIGHT ON P237 ROAD, JOIN N2, TURN LEFT AND PROCEED STRAIGHT, TURN RIGHT TO JOIN ROAD R102, PROCEED STRAIGHT TO EMPANGENI, TAKE TURNER ROAD, STRAIGHT TO B-RANK RETURN BACK ON TURNER ROAD, TURN LEFT ON R34, TURN RIGHT TO A-RANK AND RETURN.

12.5 2207442209QU10053396 - MTUBATUBA TO MANDENI

FROM APPROVED TAXI RANK IN MTUBATUBA, TURN LEFT ON INYATHI ROAD, TURN LEFT ON RIVERVIEW ROAD, TURN RIGHT ON P237 ROAD, JOIN N2, BEFORE EMPANGENI, TURN RIGHT, JOIN ROAD R102, PASS EMPANGENI, PASS GINGINDLOVU, TURN RIGHT ON ROAD P459, STRAIGHT TO MANDENI TAXI RANK AND RETURN.

RESTRICTION: ONLY DROPPING OF PASSENGERS IS ALLOWED.

12.6 22074420018410053408 - MTUBATUBATO DURBAN.

1. FROM APPROVED TAXI RANK IN MTUBATUBA, TURN LEFT ON INYATHI ROAD, LEFT ON RIVERVIEW ROAD, TURN RIGHT ON P237 ROAD, JOIN N2
ROAD, TURN LEFT, STRAIGHT EMPANGENI, TURN RIGHT TO ROAD R102, PASS EMPANGENI, STANGER, TONGAAT, VERULAM (DROPPING OFF
PASSENGERS CAN ONLY BE DONE) THAN JOIN M41 ROAD, PASS GATEWAY AND JOIN M4, PROCEED STRAIGHT TO DURBAN, TURN RIGHT ON ARGYLE
STREET, TURN LEFT ON UMNGENI ROAD, PROCEED TO LEOPARD ROAD, TURN RIGHT TO ALICE STREET STRAIGHT TO UMNGENI, TURN LEFT,
PROCEED TO UMNGENI ROAD, STRAIGHT TO DURBAN STATION AND RETURN NO IMMEDIATE PASSENGERS BETWEEN THE TWO POINTS.

RESTRICTIONS: NO PICKING UP ALONG THE ROUTE.

ALTERNATIVE ROUTE.

FROM APPROVED TAXI RANK IN MTUBATUBA, TURN LEFT IN INYATHI ROAD, TURN LEFT ON RIVERVIEW ROAD, TURN RIGHT ON P237 ROAD, JOIN N2, PROCEED STRAIGHT ON FREEWAY, PASS MTHUNZINI TOLLGATE, MVOTI PLAZA, TURN LEFT ON M4 ROAD, PASS BALLITO, MHLANGA, LALUCIA, STRAIGHT TO DURBAN, JOIN ARGYLE STREET, TURN LEFT UMNGENI ROAD, PROCEED LEOPARD ROAD, TURN RIGHT PROCEED TO WARWICK AVENUE, TURN RIGHT ALICE STREET, STRAIGHT TO UMNGENI ROAD, TURN LEFT, PROCEED ON UMNGENI ROAD, STRAIGHT TO DURBAN STATION AND RETURN.

ALTERNATIVE ROUTE.

FROM APPROVED TAXI RANK IN MTUBATUBA, TURN LEFT ON INYATHI ROAD, TURN LEFT ON RIVERVIEW, TURN RIGHT ON P237 ROAD, JOIN N2, TURN LEFT, PROCEED STRAIGHT PASS MTHUNZINI TOLLGATE, UMVOTI PLAZA, TONGATHI TOLLGATE PROCEED STRAIGHT, TURN LEFT ON ROAD R102, PROCEED STRAIGHT AND JOIN UMNGENI ROAD, TURN LEFT PROCEED AND UMNGENI ROAD, STRAIGHT TO DURBAN STATION AND RETURN.

ONLY DROPPING OF PASSENGERS IS ALLOWED.

12.7 2207442207W310053398 - MTUBATUBA TO RICHARDS BAY

FROM APPROVED TAXI RANK IN MTUBATUBA, TURN LEFT INYATHI ROAD, LEFT ON RIVERVIEW ROAD, TURN RIGHT ON P237 ROAD, JOIN N2, TURN LEFT, PROCEED STRAIGHT, TURN RIGHT ON D249, STRAIGHT TO ENSELENI, DROP AND PROCEED ON ROAD P517,CROSS N2, JOIN P231, STRAIGHT TO RICHARDS BAY AND RETURN.

12.8 22074422076I10053400 - MTUBATUBA TO NONGOMA

FROM APPROVED TAXI RANK IN MTUBATUBA TO APPROVED TAXI RANK IN NONGOMA, FROM MTUBATUBA TAXI RANK, JOIN INYATHI ROAD, TURN RIGHT ON RIVERVIEW ROAD, STRAIGHT TO JOIN ROAD P235/1, PASS HLABISA, NO PICKING UP ANDDROPPING OFF OF PASSENGERS, PROCEED STRAIGHT TO ROAD P235/1, PROCEED STRAIGHT TO NONGOMA TAXI RANK AND RETURN.

12.9 22074422074400053407 - KWAMSANE TAXI RANK TO MTUBATUBA TAXI RANK

FROM APPROVED TAXI RANK IN MTUBATUBA TO APPROVED TAXI RANK IN KWAMSANE TOWNSHIP FROM MTUBATUBA TAXI RANK, TURN LEFT ON INYATHI ROAD, TURN LEFT ON RIVERVIEW ROAD, THEN TURN RIGHT ON ROAD P237, TURN LEFT ON N2 ROAD PASS FOUR OF US, MKHONZA, EGUGULETHU SUPERMARKET KWAMKHONZA, TURN TO THE TAXI RANK AND RETURN NO RESTRICTION ON PICK UP AND DROP PASSENGERS.



LGKZNG12-2019-JUN REGION: ALL

12.10	22074422074400053406 - VULAMEHLO TAXI RANK TO MTUBATUBA TAXI RANK.
	FROM APPROVED TAXI RANK IN VULAMEHLO, PASS EMALANDA H.P.SCHOOL, EMAJUBENI, BHEKANI EZINGQAWENI, KWANSISANDE JOIN ROAD P235, STRAIGHT TO MTUBATUBA TAXI RANK AND RETURN.
12.11	22074422074400053405 - RIVERVIEW TAXI RANK TO MTUBATUBA TAXI RANK.
	FROM APPROVED TAXI RANK IN RIVERVIEW TO APPROVED TAXI RANK IN MTUBATUBA, PROCEED ON RIVERVIEW ROAD, PASS MTUBATUBA PRIMARY SCHOOL, DIRECT TO MTUBATUBA TAXI RANK AND RETURN.
12.12	2207442207TM10053401 - 7. MTUBATUBA TO HLUHLUWE.
	FROM APPROVED TAXI RANK IN MTUBATUBA TO APPROVED TAXI RANK IN HLUHLUWE, FROM MTUBATUBA TAXI RANK, STRAIGHT TO JOHN ROSS HIGHWAY, JOIN ROAD P327, TURN LEFT JOINING RIVERVIEW ROAD, TURN RIGHT AND PROCEED STRAIGHT JOINING N2 ROAD, PROCEED STRAIGHT JOINING P453, STRAIGHT TO HLUHLUWE TAXI RANK AND RETURN.
12.13	22074422074400053399 - MTUBATUBA TO HLABISA
	FROM APPROVED TAXI RANK IN MTUBATUBA TO APPROVED TAXI RANK IN HLABISA, FROM MTUBA TAXI RANK GO STRAIGHT, JOIN JOHN ROSS HIGHWAY, TURN LEFT JOIN ROAD P237,TURN RIGHT, JOIN ROAD P235-1, PROCEED STRAIGHT TO HLABISA AND RETURN.
12.14	22074422074400147455 - NKUNDUSI TAXI RANK TO MTUBATUBA TAXI RANK
	FROM APPROVED TAXI RANK IN NKUNDUSI, JOIN ROAD D1992 TO APPROVED TAXI RANK IN MTUBATUBA, PASS NKUNDUSI, QAKWINI, MFEKAYI, EMPANGENI, JOIN ROAD P380, TURN RIGHT TO JOIN N2 ROAD AND TURN LEFT ON ROAD P237, NQIMULANE, TURN RIGHT ON JOHN ROSS HIGHWAY, STRAIGHT TO MTUBATUBA TAXI RANK AND RETURN.



LGKZNG12-2019-JUN

REGION: ALL

	Province	ce of KwaZulu-Natal		REGION: ALL		
1)	Application Number: APP)108273	2)	Gazette Number: LGKZNG12-2019-JUN		
3)	Applicant: TP MNGOMEZU ID NO. 7208020573087 Association: MASIBAMBIS	JLU SANE TAXI OWNERS ASSOCIATION	4)	Applicant Address: P O BOX 54 MKUZE KWAZULU-NATAL 3965		
5)	Existing Licence Holder: NID NO. NOT APPLICABLE	IOT APPLICABLE	6)	Existing Licence Holder Address: NOT APPLICABLE		
7)	Type of application: ADD	AUTHORISATIONS/ROUTES	8)	Operating Licence Number: LGKZN0603000746		
9)	Vehicle Type: MINIBUS		10)	1 X 15 (SEATED) + 0 (STANDING)		
11)	Region: UMKHANYAKUDE					
12.1	KZPRERC2762240 - JOZINI	O MBAZWANA				
	FROM JOZINI TAXI RANK TO SAME ROUTE.) MBAZWANA TURN RIGHT INTO P444, TUR	IN RIGHT INTO	P444 TO MBAZWANA AND RETURN, PICK AND DROP USING THE		
12.2	KZPRERC2762289 - JOZINI	TO MSELENI				
	FROM JOZINI TAXI RANK TO ROUTE.) MSELENI TURN RIGHT INTO P444 TO MSE	ELENI D1885 PI	CK AND DROP AND RETURN, PICK AND DROP USING THE SAME		
12.3	KZPRERC2762338 - JOZINI	O KWAJOBE				
	FROM JOZINI TAXI RANK TO OFF USING THE SAME ROU		RIGHT INTO D	320 TO KWAJOBE PICK AND DROP AND RETURN BACK AND DROP		
12.4	KZPRERC2762387 - JOZINI	O GUJINI				
		O GUJINI TURN RIGHT INTO A1138 GUJINI P	ICK AND DROP	P AND RETURN USING THE SAME ROUTE.		
12.5	KZPRERC2762436 - JOZINI					
10.0			D1887 TO MHI	LEKAZI AND RETURN ON THE SAME ROUTE PICK AND DROP.		
12.6	KZPRERC2762485 - JOZINI					
FROM JOZINI TAXI RANK TO VELAKUKHANYA MKUZE N2 TURN LEFT INTO D464 TURN LEFT INTO D464 TURN RIGHT INTO P2-8 TI TURN RIGHT INTO A1153 TO VELAKUKHANYA AND RETURN PICK AND DROP ON THE SAME ROUTE.						
12.7	KZPRERC2762534 - JOZINI	O TSHANENI				
	FROM JOZINI TAXI RANK TO SAME ROUTE.) TSHANENI P2-8 TURN RIGHT INTO P236 T	URN LEFT INT	O D1823 TO MAVELA PICK AND DROP AND RETURN USING THE		
12.8	KZPRERC2762583 - JOZINI	O MAVELA				
	FROM JOZINI TAXI RANK TO DROP ON THE SAME ROUT		236 TURN LEF	T INTO K1823 TO MAVELA PICK AND DROP AND RETURN PICK AND		
12.9	KZPRERC2762632 - JOZINI	O PONGOLA				
	FROM JOZINI TAXI RANK TO RETURN USING THE SAME		STRAIGHT AND	D TURN RIGHT INTO N2 TO PONGOLA TOWN PICK AND DROP AND		
12.10	KZPRERC2762681 - JOZINI	O KWASIKHEMELELE				
) KWASIKHEMELELE JOZINI N2 TURN RIGH ID DROP AND RETURN USING THE SAME R		RIGHT INTO P449 LEFT D9 TURN D1834 AND GO STRAIGHT TO		
12.11	KZPRERC2762730 - JOZINI	O EKUHLEHLENI				
	FROM JOZINI TAXI RANK TO EKUHLEHLENI JOZINI N2 TURN RIGHT P522 BHAMBANANA TURN LEFT P443 TO D1841 TURN LEFT TO D1911 EKUHLEHLENI CLINIC PICK AND DROP AND RETURN USING THE SAME ROUTE.					
12.12	12 KZPRERC2762779 - JOZINI TO MANYISENI					
	FROM JOZINI TAXI RANK TO AND DROP AND RETURN U		T AT BHAMBAN	NANA TURN LEFT INTO P443 TO D1841 TO MANYISENI CLINIC PICK		
12.13	KZPRERC2762828 - JOZINI	O INGWAVUMA				
	FROM JOZINI TAXI RANK TO INGWAVUMA JOZINI N2 TURN RIGHT INTO P522 BHAMBANANA TURN LEFT INTO P443 TO INGWAVUMA PICK AND DROP AND RETURN USING THE SAME ROUTE.					
	JOZINI TO INGWAVUMA (ALTERNATIVE)					
	FROM JOZINI TAXI RANK TU DROP AND RETURN USING		522 TURN LEF	T INTO D850 TURN LEFT INTO D1837 TO INGWAVUMA PICK AND		
12.14	KZPRERC2762877 - JOZINI	KZPRERC2762877 - JOZINI TO NDUMO				
	FROM JOZINI TAXI RANK TU RETURN WITH PASSENGER		RIGHT INTO F	2443 TURN LEFT INTO P435 UP TO NDUMO PICK AND DROP AND		
12.15	KZPRERC2762926 - JOZINI	O HLUHLUWE				

FROM JOZINI TAXI RANK TURN LEFT SRAIGHT WITH JOZINI ROAD AND ON N2 TURN LEFT STRAIGHT TO HLUHLUWE TAXI RANK AND RETURN WITH PASSENGERS USING THE SAME ROUTE.



LGKZNG12-2019-JUN

REGION: ALL

12.16 KZPRERC2762975 - JOZINI TO MTUBATUBA FROM JOZINI TO MTUBATUBA TAXI RANK USING EAGLE TURN LEFT ON N2 TURN LEFT INTO R102 TO MTUBATUBA AND RETURN WITH PASSENGER USING THE SAME ROUTE. 12.17 KZPRERC2763024 - JOZINI TO EMPANGENI FROM JOZINI TAXI RANK TURN LEFT INTO P522 TURN LEFT INTO N2 STRAIGHT PASS HLUHLUWE. MTUBATUBA STRAIGHT THEN TURN RIGHT INTO P475 STRAIGHT AND TURN LEFT INTO MAIN ROAD THEN TURN RIGHT INTO TANNER ROAD UP TO B-RANK TAXI RANK AND RETURN WITH PASSENGERS USING THE SAME ROUTE. 12.18 KZPRERC2763073 - JOZINI TO MKHUZE FROM JOZINI TAXI RANK LEFT INTO N2 TAKE LEFT INTO KINGFISH LEFT INTO KLEBE UP TO MKHUZE TAXI RANK AND RETURN WITH PASSENGERS USING THE SAME ROUTE. 12.19 KZPRERC2763122 - JOZINI TO KWANGWANASE FROM JOZINI TAXI RANK TURN RIGHT INTO P522 IN T-JUCTION TURN RIGHT INTO P443 STRAIGHT TO KWANGWANASE TAXI RANK AND RETURN WITH PASSENGERS USING THE SAME ROUTE. 12.20 KZPRERC2763171 - JOZINI TO CALTONVILLE FROM JOZINI TAXI RANK TURN LEFT INTO P522, TURN RIGHT INTO N2 STRAIGHT PASS PONGOLA STRAIGHT PASS PIET RITIEF PASS ERMELO JOIN N17 TURN RIGHT INTO N3 STRAIGHT, TURN LEFT INTO R29 STRAIGHT PASS KLERSDORP THEN TURN RIGHT INTO R23 UP TO CARLTONVILLE AND RETURN WITH PASSENGERS USING THE SAME ROUTE. KZPRERC2763220 - JOZINI TO JOHANNESBURG 12.21 FROM JOZINI TAXI RANK TURN LEFT INTO P522 TURN RIGHT INTO N2 STRAIGHT INTO PONGOLA, PIET RETIEF TURN RIGHT TO R23, TURN LEFT TO MURRAY STREET R29 TO BETHAL, TRICHARD, KINROSE DEVON SPRINGS, TURN RIGHT R51, PAUL KRUGER HOOFWEG, TURN LEFT TO VOORTREKKER TO BENONI RANK, TURN LEFT TO R21 TO BOKSBURG TURN RIGHT TO R29, OR ERMELO JOIN N17 STRAIGHT THEN TURN RIGHT INTO N3 STRAIGHT, TURN RIGHT INTO M25, TURN LEFT INTO RISSIK AND THEN TURN RIGHT DEVILLERS TO PARK CITY AND RETURN OR TURN TO JOE SLOVO TURN LEFT TO WOLMARANE TURN LEFT HARRISSON TURN LEFT DEVILLIERS TO PARK CITY AND RETURN WITH PASSENGERS. JOZINI TO JOHANNESBURG (ALTERNATIVE) FROM JOZINI TAXI RANK TURN LEFT INTO P522 TURN RIGHT INTO N2 STRAIGHT INTO PONGOLA, PIET RETIEF TURN RIGHT TO R23, TURN LEFT R21
THEN TURN RIGHT R11, TURN LEFT TO MURRAY STREET R29 TO BETHAL, TRICHARD, KINROSE ALENDRA AND SPRINGS N17 TURN RIGHT
VYFDELAAN R29, TURN RIGHT R51PAUL KRUGER HOOFWEG TURN LEFT TO BENONI R29 TURN LEFT TO VOORTREKKER STRAIGHT TO BENONI TAXI
RANK TURN TO PIANTATION STREET M2, TURN LEFT TO RISSIK TURN RIGHT DEVILLIES TO PARK CITY IN JOHANNESBURG OR TURN LEFT JOE SLOVO, TURN LEFT TO WOLMARNE AND TURN LEFT HARRISSION TO DE VILLIES TO PARK CITY IN JOHANNESBURG AND RETURN WITH PASSENGERS USING THE SAME ROUTES. 12.22 KZPRERC2763269 - JOZINI TO ULUNDI FROM JOZINI TAXI RANK TURN LEFT INTO P522 TURN LEFT INTO N2 THEN TURN RIGHT INTO R618. TURN RIGHT INTO R66 STRAIGHT AND TURN RIGHT AGAIN IN PRINCESS MAGOGO UP TO ULUNDI TAXI RANK DROP OFF AND RETURN WITH PASSENGERS USING THE SAME ROUTE. 12.23 KZPRERC2763318 - JOZINI TO NONGOMA FROM JOZINI TAXI RANK TURN LEFT INTO P522. TURN LEFT ON N2 THEN TURN RIGHT INTO R618. TURN RIGHT INTO R66 UP TO NONGOMA TAXI RANK DROP OFF AND RETURN WITH PASSENGERS USING THE SAME ROUTE. 12.24 KZPRERC2763367 - JOZINI TO HLABISA FROM JOZINI TAXI RANK TURN LEFT INTO P522, TURN LEFT INTO N2 THEN TURN RIGHT INTO P450 UP TO HLABISA TAXI RANK DROP OFF AND RETURN WITH PASSENGERS USING THE SAME ROUTE KZPRERC2763416 - JOZINI TO GOLELA 12.25 FROM JOZINI TAXI RANK TURN LEFT INTO P522, TURN RIGHT INTO N2 AND TURN RIGHT INTO NO NAME ROAD GRAVELL ROAD UP TO GOLELA AND RETURN USING THE SAME ROUTE. 12.26 KZPRERC2763465 - JOZINI TO STANGER FROM JOZINI TAXI RANK TURN LEFT INTO P522, TURN RIGHT INTO N2 STRAIGHT THEN TURN LEFT INTO NO NAME ROAD AND TURN LEFT INTO STANGER UP TO STANGER TAXI RANK AND RETURN WITH PASSENGERS USING THE SAME ROUTE. 12.27 KZPRERC2763514 - JOZINI TO MABIBI FROM JOZINI TAXI RANK TURN RIGHT INTO P532, TURN RIGHT INTO P449 AND TURN LEFT INTO D9, TURN RIGHT INTO 1850 UP TO MABIBI AND RETURN USING THE SAME ROUTE. 12.28 KZPRERC2763563 - JOZINI TO EBUHLENI FROM JOZINI TAXI RANK TURN LEFT INTO P522 TURN LEFT INTO N2 THEN TURN LEFT INTO R618, TURN LEFT INTO D180, TURN RIGHT INTO D240, TURN RIGHT D1812 PICK AND DROP UP TO EBUHLENI AND RETURN USING THE SAME ROUTE. 12.29 KZPRERC2763612 - JOZINI TO MASHAVANE FROM JOZINI TAXI RANK TURN RIGHT INTO P522 GO STRAIGHT UP TO T-JUNCTION THEN TURN LEFT INTO P443, TURN RIGHT INTO P1842 UP TO MASHAVANA PICK AND DROP AND RETURN WITH PASSENGERS USING THE SAME ROUTE. 12.30 KZPRERC2763661 - JOZINI TO MANGQUNGUREZANA FROM JOZINI TAXI RANK TURN LEFT INTO P522, TURN LEFT INTO N2 THEN TURN LEFT INTO KING FISH, TURN RIGHT INTO P2/8 AND THEN TURN LEFT INTO D1887 UP TO MANGQUNGUBEZANA PICK AND DROP AND RETURN USING THE SAME ROUTE WITH PASSENGERS. 12 31 KZPRERC2763710 - JOZINI TO BIVA KI ERE FROM JOZINI TAXI RANK TURN RIGHT INTO P522, TURN RIGHT INTO P449 THEN TURN LEFT INTO D9, TURN RIGHT INTO D21 AND GO STRAIGHT UP TO BIZA PICK AND DROP AND RETURN USING THE SAME ROUTE. KZPRERC2763759 - JOZINI TO MANABA 12.32

UP TO MANABA PICK AND DROP AND RETURN USING THE SAME ROUTE AND RETURN WITH PASSENGERS

FROM JOZINI TAXI RANK TURN RIGHT INTO P522 TURN RIGHT INTO P449 THEN TURN LEFT INTO D9, TURN RIGHT INTO D1850 TURN RIGHT INTO D1882



LGKZNG12-2019-JUN REGION: ALL

12.33	KZPRERC2763808 - JOZINI TO MKHONJENI
	FROM JOZINI TAXI RANK TURN RIGHT INTO P522, TURN RIGHT INTO P449 THEN TURN LEFT INTO D9 STRAIGHT UP TO MKHONJANENI PICK AND DROP AND RETURN BACK WITH PASSENGERS.
12.34	KZPRERC2763857 - JOZINI TO GERMISTON
	FROM JOZINI TAXI RANK TURN LEFT INTO P522 TURN RIGHT INTO N2 PASS PONGOLA, PIET RETIEF, ERMELO JOIN N17 TURN RIGHT INTO R29 PASS BETHAL TRICHARD, KINROSS, LEANDRA JOIN R51 PAUL KRUGER HOUFWEG, TURN LEFT INTO R21 VOORTREKKER PASS BENONI TURN LEFT INTO R21 UP TO GERMISTONE TAXI RANK AND RETURN USING THE SAME ROUTE WITH PASSENGERS.
12.35	KZPRERC2763906 - JOZINI TO NQUTSHINI
	FROM JOZINI TAXI RANK TURN LEFT INTO P522, TURN RIGHT INTO N2 TURN LEFT INTO ZULUNYANA THEN LEFT INTO R22, TURN RIGHT INTO D675 UP TO NQUTSHINI PICK AND DROP AND RETURN USING THE SAME ROUTE.
12.36	KZPRERC2763955 - JOZINI TO VRYHEID
	FROM JOZINI TAXI RANK TURN LEFT INTO P522, TURN RIGHT INTO N2, TURN LEFT INTO R69, TURN LEFT INTO R66 THEN TURN RIGHT AT TOTAL GARAGE UP TO VRYHEID TAXI RANK DROP OFF AND RETURN BACK WITH PASSENGERS USING THE SAME ROUTE.
12.37	KZPRERC2764004 - JOZINI TO DURBAN
	FROM JOZINI TAXI RANK TURN LEFT INTO P522, TURN LEFT INTO N2 PASS MKHUZE, HLUHLUWE, MTUBATUBA, RICHARDS BAY TURN RIGHT TO EMPANGENI, MTHUNZINI, GINGINDLOVU, STANGER, UMHLALI, SHAKASKRAAL, TONGAAT, VERULAM, MOUNT EDGECOMBE, AVOCA TO DURBAN AND RETURN WITH PASSENGERS USING THE SAME ROUTE.
12.38	KZPRERC2764053 - JOZINI TO KLERKDORP
	FROM JOZINI TAXI RANK TURN LEFT INTO P522, TURN RIGHT INTO N2 STRAIGHT TO PONGOLA, PIET RETIEF, ERMELO TURN RIGHT TO R23, TURN LEFT TO R21, TURN RIGHT TO R11, TURN LEFT TO MURRAY STREET, R29 TO BETHAL TURN LEFT TO R29 TRIOCHARD, KINROSE ALEXANDRA TURN LEFT TO R50, TURN RIGHT TO N17, TURN LEFT N3 TURN LEFT TO N12, TURN LEFT TO UNDERSON DROP OFF AND RETURN WITH PASSENGERS USING THE SAME ROUTE.
12.39	KZPRERC2764102 - JOZINI TO WELKOM
	FROM JOZINI TAXI RANK TURN LEFT INTO P522 TURN RIGHT INTO N2 STRAIGHT INTO PONGOLA, PIET RETIEF TURN RIGHT TO R23, TURN LEFT R21 THEN TURN RIGHT R11, TURN LEFT TO MURRAY STREET R29 TO BETHAL, TRICHARD, KINROSS, ALENDRA, DEVON, SPRING N17 TURN LEFT TO N3 THEN TURN LEFT TO N12 CALTONVILLE, POTCHEFSTROOM TO WELKOM TAXI RANK DROP OFF AND RETURN WITH PASSENGERS USING THE SAME ROUTE.
12.40	KZPRERC2764151 - JOZINI TO NDONSA
	FROM JOZINI TAXI RANK TURN RIGHT INTO P522 TURN RIGHT TO P449 PICK AND DROP AND RETURN USING THE SAME ROUTE PICK AND DROP.
12.41	KZPRERC2764200 - JOZINI TO MABUYAKHULU
	FROM JOZINI TAXI RANK TURN RIGHT INTO P522 TURN LEFT TO P443 TO MABUYAKHULU PICK AND DROP AND RETURN ON THE SAME ROUTE.
12.42	KZPRERC2764249 - JOZINI TO EKUKHANYENI
	FROM JOZINI TAXI RANK TURN RIGHT INTO P522, TURN LEFT INTO P443 STRAIGHT UP TO BHAMBANANA TURN RIGHT TO D1842 PICK AND DROP AND RETURN ON THE SAME ROUTE.
12.43	KZPRERC2764298 - JOZINI TO EMANYISENI
	FROM JOZINI TAXI RANK TURN RIGHT INTO P522 TURN LEFT INTO P443 TO D1841 MANYISENI CLINIC AND RETURN WITH THE SAME ROUTE PICK AND DROP.
12.44	KZPRERC2764347 - JOZINI TO BHAMBANANI
	FROM JOZINI TAXI RANK TURN RIGHT INTO P522 STRAIGHT TURN LEFT INTO P443 BHAMBANANI THEN RIGHT INTO D2375 UP TO BHAMBANANI PICK AND DROP AND RETURN WITH PASSENGERS USING THE SAME ROUTE.
12.45	KZPRERC2764396 - JOZINI TO JOZINI MALL
	FROM JOZINI TAXI RANK TURN RIGHT INTO P522 THEN TURN RIGHT ON THE T-JUNCTION STRAIGHT UP TO JOZINI MALL TAXI RANK PICK AND DROP AND RETURN USING THE SAME ROUTE.
12.46	KZPRERC2764445 - JOZINI TO MBOZA
	FROM JOZINI TAXI RANK TURN RIGHT INTO P522 TURN RIGHT INTO JOZINI MALL ROAD PASS MALL, TURN LEFT INTO P1834 STRAIGHT PASS MJINDI FARM GO STRAIGHT UP TO MBOZA PICK AND DROP AND RETURN USING THE SAME ROUTE.
12.47	KZPRERC2764494 - JOZINI TO MSIYANE
	FROM JOZINI TAXI RANK TURN RIGHT INTO P522 STRAIGHT THEN TURN LEFT INTO D850 UP TO MSIYANE PICK AND DROP AND RETURN WITH PASSENGERS USING THE SAME ROUTE.



LGKZNG12-2019-JUN

REGION: ALL

1) Application Number: APP0111472

Applicant: MN BUTHELEZI ID NO. 6907230599086

Association: MAFAKATHINI HAZA MGWAGWA TAXI ASSOC.

5) Existing Licence Holder: JM BUTHELEZI

ID NO. 6507095568083

2) Gazette Number: LGKZNG12-2019-JUN

4) Applicant Address: P O BOX 935 HOWICK

KWA-ZULU NATAL

6) Existing Licence Holder Address:

P O BOX 935 HAWICK PMB

KWA-ZULU NATAL

3290

7) Type of application: DECEASED TRANSFER AND NEW OPERATING 8) Operating Licence Number: LGKZN0403000068

LICENCE

3)

9) Vehicle Type: MINIBUS11) Region: UMGUNGUNDLOVU

10) 1 X 15 (SEATED) + 0 (STANDING)

12.1 22068A22068T10053264 - MGWAGWA TO PIETERMARITZBURG

INBOUND: FROM (ORIGINAL): MGWAGWA SILINTO P390- P402 (KPV0014) TO (DESTINATION): HOSSEN HAFFEJJE (BERG) STRRANK NO.3 PATON TP JAMES (KPC0026) ROUTE: P390,D1129 (TO DULELA KPV0021), RETURN D1129 P390,KWASHIFU (KPH0069), P390, CHRIS HANI, MR135, R103, ZEEDERBER, N3, TOWN BUSH, CHATTERTON BOSHOFF, LANGALIBALELE, RITIEF, HOSSEN HAFFEJEE (BERG)OUTBOUNDI: FROM (ORIGINAL): HOSSEN HAFFEJJEE (BERG) STR RANK NO.3-PATON TO JAMMES (KPC0026) TO (DESTINATION): MGWAGWA-SILINTO P390-P402(KPV0014) RFOUTE: HOSSEN HAFFEJJEE (BERG) STR MASUKWANA (EAST), CHURCH, GREYTOWN. N3, ZEEDERBERG, R103, MR135, CHRIS HANI, KP390 KWASHIFU (KPH0069), P390, D1129 (TO DULELA-KPV0021), RETURN D1129, P390 ALTERATE ROUTINGS INBOUND: A: P390,D1129 (TO DULELA-KPV0021),

RETURN D1139, P390 KWASHIFU (KPH0069), P390, CHRIS HANI, MR139, R103, ZEEDERBERG, N3, CEDARA INTERCHANGE, N3, HILTON COLLEGE INTERCHANGE, N3,TOWN BUSH, CHATTERTON, BOSHOFF, LANGALIBALELE, RITIEF, HOSSEN HAFFEJJEE (BERG)

12.2 22068A22068T10053265 - 5. MAFAKATHINI TO PIETERMARITZBURG

INBOUND: FROM MAFAKATINI - MKHIZE - D0033 (KPV0005) HOSSEN HAFEEJJEE (BERG) STR RANK NO.3 PATON TO (KPC0026) ROUTE :D1133, P402 (TO EMALANGENI-KPV0076), P402, D1140 (TO KHOBONGO-KPV0010).

RETURN.

D11339 VIA PHENDUKA (D1133, UNNAMED RD MR135, MR135, ZEEDERBERG, N3, TOWN BUSH CHATTERTON BOSHOFF, LANGALIBALELE, RITIEF,

OUTBOUND.

FROM HOOSEN HAFFEJJEE MASUKWANA (EAST) CHURCH, GREYTOWN, N3, ZEEDERBERG, R103 MR135, UNNAMED RD OUTBOUND A D1129 (TO DULELA KPV0021).

RETURN

D1129 P390 ROUTE : D1133, (TO EMALANGENI-KPV0076).

RETURN

P402, D1140, (TO KHOBONGO- KPV0010) RETURN D1140, D1133 (VIA PHENDUKA- KPV008) D1133, UNNAMED RD MR135, R103 MAIN MORLING, SOMME.

OUTBOUND

FROM SOMME STR RANK-BELL TO HARVARD (KPV0003) TO MAFAKATHINI - MKHIZE - D11333 (KPV0005).

ALTERNATE ROUTINGS INBOUND.

A. D1133, P403, (TO EMALANGENI-KPV0076) RETURN P403 (TO KHOBONGO-KPV0010), RETURN D1140,D1133, MAIN, MORLING, SOMME.

RESTRICTION SPECIAL CONDITION DISPUTES AGAINST MAFAKATHINI TAXI ASSOCIATION.



LGKZNG12-2019-JUN

REGION: ALL

Application Number: APP0111593 1)

Applicant: BP NGCOBO 3) ID NO. 6401070722081

Association: MAFUNZE MPUMUZA INADI INCWADI T.O.A

Existing Licence Holder: SA NGCOBO 5)

ID NO. 6307125696081

Gazette Number: LGKZNG12-2019-JUN 2)

Applicant Address: 4) 339 KHOBONGWANENENI TAILORSHALT **PIETERMARTZBURG** KWA-ZULU NATAL

Existing Licence Holder Address: 6)

P. O BOX 2388 **ELANDSKOP** KWAZULU-NATAL

3200

Type of application: RENEWAL AND DECEASED TRANSFER Operating Licence Number: LGKZN0403000504 7) 8)

Vehicle Type: MINIBUS 1 X 15 (SEATED) + 0 (STANDING) 9) 10)

Region: UMGUNGUNDLOVU 11)

12.1 22068T22068T00053561 - DINDI TO PIETERMARITZBURG

INBOUND: FROM DINDI TERMINUS – D1126 (KPV0068) TO EAST STREET CLINIC RANK – EAST OFF BOOM (KPC0084). ROUTE: D1126, MR7, MOSES MABHIDA (EDENDALE), LANGALIBALELE (LONGMARKET), RETIEF, HOOSEN HAFFEJEE (BERG), MASUKWANA (EAST).

OUTBOUND: FROM EAST STREET CLINIC RANK – EAST OFF BOOM (KPC0084) TO DINDI TERMINUS – (KPV0068) ROUTE: MASUKWANA (EAST), BOON, PINE, MOSES MABHIDA (EDENDALE), MR7, D1126.

ALTERNATIVE ROUTINGS

NONE

RESTRICTION

NONE

SPECIAL CONDITIONS

NONE

DISPUTES AGAINST MAFUNZE, MPUMUZA, INADI, INCWADI TAXI ASSOCIATION

NONE

12.2 22068T22068T00053563 - ELANDSKOP TO PIETERMARITZBURG

INBOUND: FROM ELANDSKOP – ZONDI STORE TAXI TERMINUS MR7/ D1123 (KPV0023) TO BERG STREET RANK – BELOW EAST (KPC0028). ROUTE: D1122, MR7, MOSES MABHIDA (EDENDALE), LANGALIBALELE (LONGMARKET), RETIEF, HOOSEN HAFFEJEE (BERG).

OUTBOUND: FROM EAST STREET RANK NO.5 – BELOW EAST (KPC0028) TO ELANDSKOP – ZONDI STORE TAXI TERMINUS MR &/D1122(KPV0023). ROUTE: HOOSEN HAFFEJEE (BERG), MASUKWANA (EAST), BOOM, PIETERMARITZ, PINE, MOSES MABHIDA (EDENDALE), MR7, D1122. ALTERNATIVE ROUTINGS.

NONE.

RESTRICTION.

NONE.

SPECIAL CONDITIONS

NONE

DISPUTES AGAINST MAFUNZE, MPUMUZA, INADI, INCWADI TAXI ASSOCIATION.

12.3 22068T22068T00053559 - MAGWAGWA TO PIETERMARITZBURG

INBOUND: FROM MAGWAGWA TERMINUS - P390 (KPV0016)

ROUTE: VIA P390, P399, MR7, EDENDALE, LONGMARKET, RETIEF, BERG TO EAST STREET CLINIC RANK – EAST OF BOOM (KPC0084).

OUTBOUND: FROM EAST STREET CLINIC RANK- EAST OFF BOOM (KPC0084) ROUTE: VIA EAST, BOOM, PINE, KEATE, EDENDALE, MR7, P390, P399 TO MAGWAGWA TERMINUS – P390 (KPV0016).

12.4 22068T22068T00053560 - TAFULENI TO PIETERMARITZBURG

INBOUND: FROM TAFULENI TERMINUS – D1128 (KPV0062)
ROUTE VIA D1128, MR7, EDENDALE, LONGMARKET, RETIEF, BERG, EAST TO EAST STREET CLINIC RANK – EAST OF BOOM (KPC0084).

OUTBOUND:FROM EAST STREET CLINIC RANK- EAST OFF BOOM (KPC0084) ROUTE VIA EAST, BOOM, PINE, KEATE, EDENDALE, MR7, D1128 TO TAFULENI TERMINUS – D1128 (KPV0062)



REGION: ALL

LGKZNG12-2019-JUN

22068T22068T00053564 - 9. DEEPDALE TO PIETERMARITZBURG 12.5

INBOUND FROM: DEEPDALE TO BERG STREET RANK NO9.5 - BELOW EAST (KPC0028).

ROUTE: P124, MR7, MOSES MABHIDA (EDENDALE), LANGALIBALELE (LONGMARKET), RETIEF, HOOSEN HAFFEJEE (BERG).

OUTBOUND FROM: BERG STREET RANK NO.5 - BELOW EAST (KPC0028) TO DEEPDALE.

ROUTE: HOOSEN HAFFEJEE (BERG), MASUKWANA (EAST), PIETERMARITZ, PINE, MOSES MABHIDA(EDENDALE), MR7, P124.

ALTERNATIVE ROUTINGS

NONE

RESTRICTION

NONE

SPECIAL CONDITIONS

NONE

DISPUTES AGAINST MAFUNZE, MPUMUZA, INADI, INCWADI TAXI ASSOCIATION

12.6 22068T22068T00053565 - 10. NCWADI TO PIETERMARITZBURG

INBOUND FROM: NCWADI TO BERG STREET RANK NO.5 - BELOW EAST (KPC0028).

ROUTE: P121, MR7, MOSES MABHIDA (EDENDALE), LANGALIBALELE (LONGMARKET), RETIEF, HOOSEN HAFFEJEE (BERG).

OUTBOUND FROM: BERG STREET RANK NO.5 - BELOW EAST (KPC0028) TO NCWADI.

ROUTE: HOOSEN HAFFEJEE (BERG), MASUKWANA (EAST), PIETERMARITZ, PINE, MOSES MABHIDA (EDENDALE), MR7, P121.

DISPUTES AGAINST MAFUNZE, MPUMUZA, INADI, INCWADI TAXI ASSOCIATION

12.7 22068T22068T00053566 - 11, QANDA TO PIETERMARITZBURG

INBOUND FROM: QANDA TERMINUS – D1127 (KPV0065) TO EAST STREET CLINIC RANK – EAST OFF BOOM (KPC0084). ROUTE: D1127, MR7, MOSES MABHIDA (EDENDALE), LANGALIBALELE (LONGMARKET), RETIEF, HOOSEN HAFFEJEE (BERG), MASUKWANA (EAST).

OUTBOUND FROM: EAST STREET CLINIC RANK – EAST OFF BOOM (KPC0084) TO QANDA TERMINUS – D1127 (KPV0065). ROUTE: MASUKWANA (EAST), BOOM, PINE, MOSES MABHIDA (EDENDALE) MR7, D1127.

ALTERNATIVE ROUTINGS

NONE RESTRICTION

NONE

SPECIAL CONDITIONS

NONE DISPUTES AGAINST MAFUNZE, MPUMUZA, INADI, INCWADI TAXI ASSOCIATION

NONE

12.8 22068T22068T00053555 - 1. MAFUNZE TO PIETERMARITZBURG

INBOUND.

FROM: MAFUNZE ROUTE VIA D1123, D1124, MR 7, EDENDALE, LONGMARKET, RETIEF, BERG TO BERG STREET RANK NO. 5 - BELOW EAST (KPC0028).

OUTBOUND

FROM BERG STREET RANK NO. 5 - BELOW EAST (KPC0028)"

ROUTE VIA BERG, EAST, PIETERMARITZ, PINE, KÈATE, EDÉNDALE, MR 7, D1124, D1123 TO MAFUNZE - D1123(KPV0036).

12.9 22068T22068T00053556 - 2. GIBSON GATE TO PITERMARITZBURG

> INBOUND FROM: GIBSON GATE TERMINUS - SEVONTEIN PRISON (KPV0032) ROUTE: VIA UNNAMED ROAD, D1124, MR7, EDENDALE, LONGMARKET, RETIEF, BERG TO BERG STREET RANK NO.5 – BELOW EAST (KPC0028).

OUTBOUND FROM: BERG STREET RANK, NO. 5 BELOW EAST (KPC0028).

ROUTE VIA BERG, EAST, PIETERMARITZ, PINE, KEATE, EDENDALE, MR 7, D1124, UNNAMED ROAD TO GIBSON GATE TERMINUS – SEVONTEIN PRISON (KPV0032).

12.10 22068T22068T00053557 - 3 ZONDI STORE TO PIETERMARITZBURG

INBOUND FROM: MAFAKATHINI – ZONDI STORE – D1122/P 402 (KPV0012). ROUTE VIA D1122, MR7, EDENDALE, LONGMARKET, RETIEF, BERG TO BERG STREET RANK NO.5 – BELOW EAST (KPC0028).

OUTBOUND FROM:BERG STREET RANK NO.5 BELOW EAST (KPC0028). ROUTE VIA BERG, EAST, PIETERMARITZ, PINE, KEATE, EDENDALE, MR7, D112 TO MAFAKATHINI – ZONDI STORE – D1122/P402 (KPV0012).

22068T22068T00053558 - 4. MASWAZINI TO PIETERMARITZBURG 12.11

INBOUND FROM: MASWAZINI TERMINUS – D1139 (KPV0084). ROUTE VIA D1139, P402, MR7, EDENDALE, LONGMARKET, RETIEF, BERG TO BERG STREET RANK NO.5 – BELOW EAST (KPC0028).

OUTBOUND FROM: BERG STREET RANK NO.5 BELOW EAST (KPC0028)

"ROUTE VIA BERG, EAST, PIETERMARITZ, PINE, KEATE, EDENDALE, MR7, D1139 TO MASWAZINI TERMINUS – D1139 (KPV0084).



LGKZNG12-2019-JUN

REGION: ALL

1)	Application Number: APP0111600	2)	Gazette Number: LGKZNG12-2019-JUN	
3)	Applicant: BP NGCOBO ID NO. 6401070722081 Association: MAFUNZE MPUMUZA INADI INCWADI T.O.A	4)	Applicant Address: 339 KHOBONGWANENI TAYLORS HALT PIETERMARTZBURG KWA-ZULU NATAL 3200	
5)	Existing Licence Holder: SA NGCOBO ID NO. 6307125696081	6)	Existing Licence Holder Address: P. O BOX 423 PLESSISLAIR KWAZULU-NATAL KWA-ZULU NATAL 3216	
7)	Type of application: RENEWAL AND DECEASED TRANSFER	8)	Operating Licence Number: LKNKZN0114244	
9)	Vehicle Type: MINIBUS	10)	1 X 15 (SEATED) + 0 (STANDING)	
11)	Region: UMGUNGUNDLOVU			
12.1	22068T22068T00053554 - CHARTER SERVICE			
	FROM MAFUNZE, MPUMUZA, INADI, INCWADI TAXI RANK TO POINTS WITH PASSENGERS ON ROUTE.	IN THE PF	ROVINCE OF KZN ONLY. NO PICKING UP OR SETTING DOWN OF	
12.2	22068T22068T00053555 - 1. MAFUNZE TO PIETERMARITZBURG			
	INBOUND. FROM: MAFUNZE ROUTE VIA D1123, D1124, MR 7, EDENDALE, LONGMARK	ET, RETIE	F, BERG TO BERG STREET RANK NO. 5 – BELOW EAST (KPC0028).	
	OUTBOUND. FROM BERG STREET RANK NO. 5 - BELOW EAST (KPC0028)" ROUTE VIA BERG, EAST, PIETERMARITZ, PINE, KEATE, EDENDALE, MR 7, D1124, D1123 TO MAFUNZE – D1123(KPV0036).			
12.3	22068T22068T00053556 - 2. GIBSON GATE TO PITERMARITZBURG			
	INBOUND FROM: GIBSON GATE TERMINUS – SEVONTEIN PRISON (KPV0032). ROUTE: VIA UNNAMED ROAD, D1124, MR7, EDENDALE, LONGMARKET, RETIEF, BERG TO BERG STREET RANK NO.5 – BELOW EAST (KPC0028).			
	OUTBOUND FROM: BERG STREET RANK, NO. 5 BELOW EAST (KPC0028). ROUTE VIA BERG, EAST, PIETERMARITZ, PINE, KEATE, EDENDALE, MR 7, D1124, UNNAMED ROAD TO GIBSON GATE TERMINUS – SEVONTEIN PRISON (KPV0032).			
12.4	22068T22068T00053557 - 3. ZONDI STORE TO PIETERMARITZBURG .			
	INBOUND FROM: MAFAKATHINI – ZONDI STORE – D1122/P 402 (KPV0012). ROUTE VIA D1122, MR7, EDENDALE, LONGMARKET, RETIEF, BERG TO BERG STREET RANK NO.5 – BELOW EAST (KPC0028).			
	OUTBOUND FROM:BERG STREET RANK NO.5 BELOW EAST (KPC0028). ROUTE VIA BERG, EAST, PIETERMARITZ, PINE, KEATE, EDENDALE, MR7, I	D112 TO N	MAFAKATHINI – ZONDI STORE – D1122/P402 (KPV0012).	
12.5	22068T22068T00053558 - 4. MASWAZINI TO PIETERMARITZBURG			
	INBOUND FROM: MASWAZINI TERMINUS – D1139 (KPV0084). ROUTE VIA D1139, P402, MR7, EDENDALE, LONGMARKET, RETIEF, BERG TO BERG STREET RANK NO.5 – BELOW EAST (KPC0028).			
	OUTBOUND FROM: BERG STREET RANK NO.5 BELOW EAST (KPC0028) "ROUTE VIA BERG, EAST, PIETERMARITZ, PINE, KEATE, EDENDALE, MR7, D1139 TO MASWAZINI TERMINUS – D1139 (KPV0084).			
12.6	22068T22068T00053559 - MAGWAGWA TO PIETERMARITZBURG			
	INBOUND: FROM MAGWAGWA TERMINUS – P390 (KPV0016). ROUTE: VIA P390, P399, MR7, EDENDALE, LONGMARKET, RETIEF, BERG TO	O EAST S	TREET CLINIC RANK – EAST OF BOOM (KPC0084).	
	OUTBOUND: FROM EAST STREET CLINIC RANK- EAST OFF BOOM (KPC008 ROUTE: VIA EAST, BOOM, PINE, KEATE, EDENDALE, MR7, P390, P399 TO M		VA TERMINUS – P390 (KPV0016).	
12.7	22068T22068T00053560 - TAFULENI TO PIETERMARITZBURG			
	INBOUND: FROM TAFULENI TERMINUS – D1128 (KPV0062) ROUTE VIA D1128, MR7, EDENDALE, LONGMARKET, RETIEF, BERG, EAST	TO EAST	STREET CLINIC RANK – EAST OF BOOM (KPC0084).	
	OUTBOUND:FROM EAST STREET CLINIC RANK- EAST OFF BOOM (KPC0084) ROUTE VIA EAST, BOOM, PINE, KEATE, EDENDALE, MR7, D1128 TO TAFULENI TERMINUS – D1128 (KPV0062).			



LGKZNG12-2019-JUN **REGION: ALL**

22068T22068T00053561 - DINDI TO PIETERMARITZBURG 12.8

> INBOUND: FROM DINDI TERMINUS - D1126 (KPV0068) TO EAST STREET CLINIC RANK - EAST OFF BOOM (KPC0084) ROUTE: D1126, MR7, MOSES MABHIDA (EDENDALE), LANGALIBALELE (LONGMARKET), RETIEF, HOOSEN HAFFEJEÉ (BERG), MASUKWANA (EAST).

OUTBOUND: FROM EAST STREET CLINIC RANK – EAST OFF BOOM (KPC0084) TO DINDI TERMINUS – (KPV0068) ROUTE: MASUKWANA (EAST), BOON, PINE, MOSES MABHIDA (EDENDALE), MR7, D1126.

ALTERNATIVE ROUTINGS

NONE

RESTRICTION

NONE

SPECIAL CONDITIONS

NONE

DISPUTES AGAINST MAFUNZE, MPUMUZA, INADI, INCWADI TAXI ASSOCIATION

NONE

12.9 22068T22068T00053563 - ELANDSKOP TO PIETERMARITZBURG

INBOUND: FROM ELANDSKOP – ZONDI STORE TAXI TERMINUS MR7/ D1123 (KPV0023) TO BERG STREET RANK – BELOW EAST (KPC0028). ROUTE: D1122, MR7, MOSES MABHIDA (EDENDALE), LANGALIBALELE (LONGMARKET), RETIEF, HOOSEN HAFFEJEE (BERG).

OUTBOUND: FROM EAST STREET RANK NO.5 – BELOW EAST (KPC0028) TO ELANDSKOP – ZONDI STORE TAXI TERMINUS MR &/D1122(KPV0023). ROUTE: HOOSEN HAFFEJEE (BERG), MASUKWANA (EAST), BOOM, PIETERMARITZ, PINE, MOSES MABHIDA (EDENDALE), MR7, D1122. ALTERNATIVE ROUTINGS.

RESTRICTION. NONE.

SPECIAL CONDITIONS

NONE

DISPUTES AGAINST MAFUNZE, MPUMUZA, INADI, INCWADI TAXI ASSOCIATION.

12.10 22068T22068T00053564 - 9. DEEPDALE TO PIETERMARITZBURG

INBOUND FROM: DEEPDALE TO BERG STREET RANK NO9.5 - BELOW EAST (KPC0028).

ROUTE: P124, MR7, MOSES MABHIDA (EDENDALE), LANGALIBALELE (LONGMARKET), RETIEF, HOOSEN HAFFEJEE (BERG).

OUTBOUND FROM: BERG STREET RANK NO.5 - BELOW EAST (KPC0028) TO DEEPDALE.

ROUTE: HOOSEN HAFFEJEE (BERG), MASUKWANA (EAST), PIETERMARITZ, PINE, MOSES MABHIDA(EDENDALE), MR7, P124.

ALTERNATIVE ROUTINGS

NONE

RESTRICTION NONE

SPECIAL CONDITIONS

NONE

DISPUTES AGAINST MAFUNZE, MPUMUZA, INADI, INCWADI TAXI ASSOCIATION

12.11 22068T22068T00053565 - 10. NCWADI TO PIETERMARITZBURG

INBOUND FROM: NCWADI TO BERG STREET RANK NO.5 - BELOW EAST (KPC0028).

ROUTE: P121, MR7, MOSES MABHIDA (EDENDALE), LANGALIBALELE (LONGMARKET), RETIEF, HOOSEN HAFFEJEE (BERG).

OUTBOUND FROM: BERG STREET RANK NO.5 - BELOW EAST (KPC0028) TO NCWADI.

ROUTE: HOOSEN HAFFEJEE (BERG), MASUKWANA (EAST), PIETERMARITZ, PINE, MOSES MABHIDA (EDENDALE), MR7, P121.

DISPUTES AGAINST MAFUNZE, MPUMUZA, INADI, INCWADI TAXI ASSOCIATION NONE

12.12 22068T22068T00053566 - 11. QANDA TO PIETERMARITZBURG

INBOUND FROM: QANDA TERMINUS – D1127 (KPV0065) TO EAST STREET CLINIC RANK – EAST OFF BOOM (KPC0084). ROUTE: D1127, MR7, MOSES MABHIDA (EDENDALE), LANGALIBALELE (LONGMARKET), RETIEF, HOOSEN HAFFEJEE (BERG), MASUKWANA (EAST).

OUTBOUND FROM: EAST STREET CLINIC RANK – EAST OFF BOOM (KPC0084) TO QANDA TERMINUS – D1127 (KPV0065) ROUTE: MASUKWANA (EAST), BOOM, PINE, MOSES MABHIDA (EDENDALE) MR7, D1127.

ALTERNATIVE ROUTINGS

NONE RESTRICTION

NONE SPECIAL CONDITIONS

NONE

DISPUTES AGAINST MAFUNZE, MPUMUZA, INADI, INCWADI TAXI ASSOCIATION

NONE

2)

4)

6)



GAZETTE

LGKZNG12-2019-JUN

REGION: ALL

Application Number: APP0111859 1)

Applicant: B NGCOBO 3) ID NO. 6009065803087

Association: INANDA TAXI OWNERS ASSOCIATION

Existing Licence Holder: NOT APPLICABLE 5)

Type of application: NEW OPERATING LICENCE 7)

Vehicle Type: MINIBUS 9) Region: GREATER NORTH 11)

ID NO. NOT APPLICABLE

Operating Licence Number: LGKZN1403000078 8)

Existing Licence Holder Address:

Gazette Number: LGKZNG12-2019-JUN

SUTTON CRESCENT. MORNINGSIDE DURBAN, KWA ZULU NATAL KWA-ZULU NATAL

10) 1 X 15 (SEATED) + 0 (STANDING)

Applicant Address

NOT APPLICABLE

310 SUTTONMERER

12.1 2206OA2206LS00049212 - 1.5 EMTSHEBHENI TO DURBAN VIA CONGO INANDA: CONGO TO DURBAN

FROM THE STARTING POINT AT EMSTHEBHENI TAXI RANK ON M25/MR93, ALONG MR93 AROUND THE CIRCLE, TURNING RIGHT INTO M27, ALONG M27, TURNING RIGHT INTO UN-NAMED ROAD AND PROCEED TO CONGO AND RETURN ALONG THE SAME ROUTE TURNING LEFT INTO M27, ALONG M27, TURN LEFT INTO MR93, ALONG MR93, INTO KWAMASHU HIGHWAY (M25), INTO NORTH COAST ROAD (R12), INTO UMGENI ROAD, (INTO SOLDIER'S WAY AND PROCEED TO SOLDIER'S WAY TAXI RANK), OR (RIGHT INTO LEOPOLD STREET, RIGHT INTO WARWICK AVENUE, INTO CENTENARY ROAD, AND PROCEED TO CENTENARY ROAD TAXI RANK). ALTERNATIVELY

ALTERNATIVELY

UMGENI ROAD, (LEFT INTO ARGYLE ROAD, RIGHT INTO BRICKHILL ROAD, INTO POINT ROAD, RIGHT INTO BAY TERRACE, RIGHT INTO STANGER STREET, LEFT INTO ORDNANCE ROAD, LEFT INTO SOLDIER'S WAY, RIGHT INTO QUEEN STREET, RIGHT INTO FIELD STREET AND PROCEED TO SOLDIER'S WAY TAXI RANK). SOLDIER'S WAY, RIGHT INTO QUEEN STREET, INTO RUSSEL STREET, LEFT INTO LEOPOLD STREET, RIGHT INTO WARWICK AVENUE, INTO CENTENARY ROAD AND PROCEED TO CENTENARY ROAD TAXI RANK. SOLDIER'S WAY, RIGHT INTO PINE STREET, INTO RUSSEL STREET, LEFT INTO LEOPOLD STREET, RIGHT INTO WARWICK AVENUE, INTO CENTENARY ROAD AND PROCEED TO CENTENARY ROAD TAXI RANK. RIGHT INTO LEOPOLD STREET, RIGHT INTO WARWICK AVENUE, RIGHT INTO ALICE STREET, RIGHT INTO SOLDIER'S WAY AND PROCEED TO SOLDIER'S WAY TAXI RANK

12.2 2206OA21004R00049215 - EMTSHEBHENI TO DURBAN VIA NAMIBIA (INANDA):

NAMIRIA TO DURBAN

NAMIBIA TO DURBAN
FROM THE STARTING POINT AT EMTSHEBHENI TAXI RANK ON M25/MR93, ALONG MR93 AROUND THE CIRCLE, PROCEED STRAIGHT PASSING INANDA
POLICE STATION, ALONG NEWLANDS EXPRESS WAY, TURNING INTO F16 TREE ROAD, ALONG F16 TREE ROAD, TURNING LEFT INTO AN UN-NAMED
ROAD TO NAMIBIA, CONTINUE ALONG AN UN-NAMED ROAD, TURN RIGHT INTO F16 TREE ROAD, RIGHT INTO NEWLANDS EXPRESS WAY, ALONG
NEWLANDS EXPRESS WAY, INTO MR93, ALONG MR93, INTO KWAMASHU HIGHWAY (M25), ALONG M25, TURN RIGHT INTO N2, ALONG N2, LEFT INTO
M21 OFF-RAMP, CONTINUE ALONG THE OFF-RAMP TO THE INTERSECTION WITH M19 (UMGENI ROAD), LEFT INTO M19, INTO UMGENI ROAD (R102),
N21 CM32 INVESTIL POAD AND CONTINUE AS PER (14) OR (15) ABOVE ALONG UMGENI ROAD AND CONTINUE AS PER (1.4) OR (1.5) ABOVE.

12.3 2206OA21004R00049216 - INANDA TO DURBAN

INANDA GLEBE' NAMIBIA/ MASTEBHINI/ NONHLANHLA'S PLACE FROM EMTSHEBHENI TAXI RANK ON M25/MR93, ALONG THE M25, PASSING THE INANDA GLEBE' NAMIBIA' MAS LEBHINI/ NONHLANHLA'S PLACE FHOM EMI SHEBHENI TAXI HANK ON M25/MH93, ALONG THE M25, PASSING THE TRAFFIC CIRCLE, INTO NEWLANDS EXPRESS WAY (P138), PASSING INANDA POLICE STATION-(INTO EMASTEBHISINI OR TURN LEFT INTO BHEKUZULU DRIVE, ALONG BHEKUZULU DRIVE, TURN LEFT INTO A ROAD LEADING TO NAMIBIA AND RETURN TURNING TO BHEKUZULU DRIVE OR TURNING LEFT INTO ITHENDE DRIVE PASSING THE FIRST LEFT, TURNING LEFT JUST BEFORE ETHEMBENI BUTCHERY, ALONG THIS ROAD UNTIL THE T-JUNCTION WITH BHEKUZULU DRIVE, TURN LEFT INTO BHEKUZULU DRIVE, RIGHT INTO P138 AND PROCEED TO TAXI RANK IN EMTSHEBHENI ON M25/MR93.

2206OA21004R00049217 - EMTSHEBHENI TO UMHLANGA ROCKS

LEFT INTO AN OFF-RAMP TO THE M41, RIGHT INTO THE M41, ALONG THE M41, LEFT INTO AN OFF-RAMP TO UMHLANGA ROCKS DRIVE, LEFT INTO THE M2, ALONG THE M2, LEFT INTO AN OFF-RAMP TO THE M41, RIGHT INTO THE M41, ALONG THE M41, LEFT INTO AN OFF-RAMP TO UMHLANGA ROCKS DRIVE, LEFT INTO UMHLANGA ROCKS DRIVE, INTO LIGHTHOUSE ROAD, LEFT INTO TANAGER WAY TO AN APPROVED TAXI RANK ON TANAGER WAY.

12.5 2206OA21004R00049218 - INANDA TO DURBAN

PROM ANY OF THE ABOVE ROUTES IN 1 TO DURBAN: VIA SPHAGHETTI JUNCTION.

INTO MR93, ALONG MR93, INTO KWAMASHU HIGHWAY (M25), ALONG M25 TURN RIGHT INTO THE N2, ALONG THE N2, LEFT INTO THE N3 ON RAMP, ALONG THE N3, INTO OLD DUTCH ROAD? (LEFT INTO CENTENARY ROAD AND PROCEED TO CENTENARY ROAD TAXI RANK) OR (INTO ALICE STREET, RIGHT INTO SOLDIERS WAY AND PROCEED TO SOLDIERS WAY TAXI RANK AND RETURN AS FOLLOWS: RETURN ROUTES

1.1. FROM CENTENARY ROAD TAXI RANK RETURN TO WESTERN FREEWAY, M3 AND RETURN TO STARTING POINT ALONG THE SAME ROUTE IN REVERSE

4.2. FROM SOLDIERS WAY TAXI RANK INTO PINE STREET AND PROCEED TO THE WESTERN FREEWAY (N3) AND RETURN TO THE STARTING POINT AS

IN 3-1.

5. FROM ANY OF THE ABOVE STARTING POINTS TO DURBAN : VIA NORTH COAST ROAD:
INTO MR93, ALONG THE MR93, INTO KWAMASHU HIGHWAY (M25), ALONG M25, INTO NORTH COAST ROAD, INTO UMGENI ROAD AND CONTINUE AS

PER(1.4) OR (1.5) ABOVE.

12.6 2206OA21004B00049219 - EMTSHEBHENLTO DUBBAN

22000210042109-19-1-EWISHERIEM TO DORDAW
FROM EMTSHEBHENI TAXI RANK ON M25/MR93, ALONG MR93, INTO KWAMASHU HIGHWAY (M25), ALONG THE M25, LEFT INTO THE N2, ALONG THE N2,
LEFT INTO AN OFF-RAMP TO THE M41, RIGHT INTO THE M41, ALONG THE M41, LEFT INTO AN OFF-RAMP TO UMHLANGA ROCKS DRIVE, LEFT INTO
UMHLANGA ROCKS DRIVE, INTO LIGHTHOUSE ROAD, LEFT INTO TANAGER WAY TO THE APPROVED TAXI RANK IN TANAGER WAY. RETURN ROUTE:

UMHLANGA ROCKS TO EMTSHEBHENI FROM AN APPROVED TAXI RANK IN TANAGER WAY, ALONG TANAGER WAY, RIGHT INTO LAGOON DRIVE, RIGHT INTO LIGHTHOUSE ROAD, INTO

UMHLANGA ROCKS DRIVE, ALTERNATE 1

RIGHT INTO THE ON-RAMP TO THE M41, ALONG THE M41, LEFT INTO THE N2, ALONG THE N2, LEFT INTO THE OFF-RAMP TO KWAMASHU HIGHWAY (M25), RIGHT INTO KWAMASHU HIGHWAY, ALONG M25, INTO MR93, AND PROCEED TO EMTSHEBHENI TAXI RANK ON M25/MR93. ALTERNATE 2

MINITURALE WILLIAMS AND PROCEED TO EMTSHEBHENI TAXI RANK ON M25/MR93.

RESTRICTION NO SETTING DOWN OF PASSENGERS ON UMHLANGA ROCKS DRIVE AND BLACKBURN ROAD ON RETURN LEG. PASSENGERS TO BE DROPPED OFF ONLY ON FORWARD LEG.

12.7

2206OA21004R00049220 - PUTCO DEPORT TO DURBAN VIA MSHAYAZAFE FROM EMTSHEBHENI TAXI RANK ON M25/MR93, ALONG M25, TURN RIGHT INTO KWAMSHAYAZAFE (OLD CASSIM STORE), PROCEED ALONG THAT ROAD, TURNING RIGHT BEFORE DEPART, PROCEED ALONG THE NARROW ROAD AND RETURN TURNING RIGHT INTO M25 AND PROCEED AS IN (1.4) OR (1.5) ABOVE

12.8



GAZETTE

LGKZNG12-2019-JUN

REGION: ALL

2206OA21004R00049221 - PUTCO DEPOT TO DURBAN

PUTCO DEPORT/SPORTS GROUND/SAWOTIFROM: EMTSHEBHENI TAXI RANK ON M25/MR93, ALONG M25, PASSING SHEMBE
MEMEORIAL/KWAMAWULA, TURN LEFT INTO A ROAD OPPOSITE THE ROAD LEADING TO THE OLD PUTCO DEPORT, ALONG THIS ROAD TURNING LEFT JUST AFTER THE SPORTS GROUND, CONTINEU PASSING KWASAWOTI, AT THE T-JUNCTION TURN RIGHT PROCEEDING UNTIL THE T-JUNCTION WHICH BECOMES WESTHAM DRIVE, TURN RIGHT PASSING THE SPORTS GROUND, TURN LEFT INTO M25.

12.9 2206RP21004R00049209 - AMATIKWE TO DURBAN FROM EMTSHEBHENI TAXI RANK ON MR25/MR93. ALONG MR93. AROUND THE CIRCLE. PROCEED TURNING RIGHT INTO M27. AND PROCEED TO AMATIKWE(SS), AND RETURN ALONG M27, TURN LEFT INTO MR93, ALONG MR93, INTO KWAMASHU HIGHWAY(M25), ALONG M25, RIGHT INTO N2, ALONG N2, LEFT INTO INANDA ROAD, M21) OFF-RAMP, LEFT INT INTO INANDA ROAD, ALONG INANDA ROAD, INTO SEA COW LAKE ROAD, RIGHT INTO NORTH COAST ROAD, INTO UMGENI ROAD

2206OA21004R00049210 - NYONI THWELENYE TO DURBAN 12.10

> FROM EMTSHEBHENI TAXI RANK ON MR25/MR93. AROUND THE CIRCLE. TURNING RIGHT INTO M27. ALONG M27. PASSING HLOLOHOLO AND PROCEED ALONG ALONG ROAD TO NYON! THWELENYE, AND RETURN TO M27, ALONG M27, LET INTO MR93, ALONG MR93, INTO MR936, INTO KWAMASHU HIGHWAY(M25), ALONG M25, RIGHT INTO THE N2, LEFT INTO INANDA ROAD(M21) OFF-RAMP, LEFT INTO INANDA ROAD, ALONG INANDA ROAD, INTO SEA COW LAKÉ ROAD, RIGHT INTO NORTH COAST ROAD, INTO UMGENI ROAD AND CONTINUE AS PER (1.4) OR (1.5) BELOW.

2206OA21004B00049213 - EMSTHEBHENI TO DUBBAN VIA EMACHOBENI (INANDA) / GWALA'S HOUSE 12.11

FROM THE STARTING POINT AT EMSTHARHENI TAXI RANK ON M25/MR93. ALONG MR93 AROLIND THE CIRCLE. PROCEED STRAIGHT PASSING INANDA POLICE STATION, ALONG NEWLANDS EXPRESS WAY(D138), ALONG NEWLANDS EXPRESS WAY, TURNING LEFT INTO DALMENY ROAD, CONTINUE PASSING (ETHEMBENI) STORE TO EMEPHENI.

RETURN.

ALONG DALMENNY ROAD, TURNING LEFT INTO NEWLANDS EXPRESS WAY, PROCEED ALONG NEWLANDS EXPRESS WAY TO GWALA'S HOUSE AND RETURN ALONG NEWLANDS EXPRESS WAY, INTO MR93, ALONG MR93, INTO KWAMASHU HIGHWAY (M25), ALONG M25, RIGHT INTO N2, ALONG N2,LEFT INTO M25 OFF-RAMP, (LEFT INTO M21 (INANDA ROAD), ALONG M21, INTO SEA COW LAKE ROAD, RIGHT INTO NORTH COAST ROAD OR PROCEED ALONG THE OFF-RAMP, TURN LEFT INTO M19 (UMGENI ROAD) INTO UMGENI ROAD (R102), ALONG UMGENI ROAD, AND CONTINUE AS PER (1.4) OR (1.5).

12.12 2206OA21004R00049214 - NGONGWENI TO DURBAN

FROM THE TAXI RANK AT EMSTHEBHENI ON M25/MR93, ALONG MR93 PASSING THE TRAFFIC CIRCLE INTO NEWLANDA EXPRESS WAY (P138), ALONG P138, TURING RIGHT AFTER PASSING EMASTEBHENI, CONTINUE ALONG THE ROADP138, TURNING RIGHT AFTER PASSING EMASTEBHISINI, CONTINUE ALONG THE ROAD TURNING RIGHT INTO OLD MACHOBENI ROAD, ALONG OLD MACHOBENI ROAD, TURN LEFT NEAR THE OLD POST OFFICE BUILDING AND CONTINUE PASSING ZIMELENI STORE CONTINUE PASSING VUSUKUKHANYA PRIMARY SCHOOL. AT THE T-JUNCTION WITH M27 AND PROCEED UNTIL THE T-JUNCTION WITH M27 AND PROCEED TO EMTSHEBHENI TAXI RANK ON M25/MR93.

12.13 2206LS2206OA00049231 - RETURN ROUTES: DURBAN TO INANDA (EMTSHEBHENI TAXI RANK)

3.1. FROM SOLDIERS WAY TAXI RANK, RIGHT INTO FIELD STREET, INTO ALBERT STREET, INTO UMGENI ROAD (R102) INTO NORTH COAST ROAD, INTO KWAMASHU HIGHWAY (M25), INTO MR93 AND PROCEED TO EMTSHEBHENI TAXI RANK AND TO ANY OF THE STARTING POINTS MENTIONED IN THE FORWARD JOURNEY.

3.2. RIGHT INTO FIELD STREET, LEFT INTO LEOPOLD STREET, INTO CANNONGATE ROAD INTO THE N3, ALONG THE N3 (WEST BOUND), INTO THE N2, ALONG THE N2, LEFT INTO KWAMASHU HIGHWAY (M25), ALONG THE M25AND PROCEED AS IN (1.4.) ABOVE IN REVERSE TO THE STARTING POINT.

2206LS2206OA00049232 - FROM CENTENARY ROAD TAXI RANK

RIGHT INTO MARKET ROAD, LEFT INTO ALICE STREET, LEFT INTO ALBERT STREET INTO UMGENI ROAD, INTO NORTH COAST ROAD, INTO KWAMASHU HIGHWAY (M25) INTO M93, PROCEED TO EMTSHEBHENI TAXI RANK AND TO ANY OF THE STARTING POINTS MENTIONED ON THE FORWARD JOURNEY

RIGHT INTO MARKET ROAD, ALONG MARKET ROAD, RIGHT INTO LEOPOLD STREET, INTO CANONGATE ROAD, INTO THE N3 ALONG THE N3 (WEST BOUND), INTO THE N2 ALONG THE N2, LEFT INTO KWAMASHU HIGHWAY (M25), ALONG THE M25 AND PROCEED A IN (1.5) ABOVE IN REVERSE TO THE

12.15 2206O52206LS00049239 - CENTENARY TO SOLDIERS WAY

FROM ANY OF THE ABOVE STARTING POINTS TO DURBAN:VIA NORTH COAST ROAD:INTO MR93,ALONG THE MR93, INTO KWAMASUH HIGHWAY (M25) ALONG M25,INTO NORTH COAST ROAD, INTO UMGENI ROAD AND CONTINUE AS PER (1.4)OR(1.5).

2206OA21004R00049208 - 1. MTSEBHENI TO DURBAN VIA EKUKHANYENI

1.1 EKUKHANYENI TO DURBAN

1.1 EKUKHANYENI 10 DUHBAN FROM EMTSHEBHENI TAXI RANK(DESPATCHING POINT)ONM25/MR93, ALONG MR93, AROUND THA CIRCLE, PROCEED AND TURNING RIGHT INTO M27, ALONG M27 AND PROCEED INTO EKUKHANYENI, RETURN ALONG M27, TURNING LEFT INTO MR93, ALONG MR93, INTO KWAMASHU HIGHWAY(M25), ALONG M25, RIGHT INTO N2, ALONG THE N2, TURNING LEFT AT THE OFF-RAMP TO M21(INANDA ROAD), LEFT INTO INANDA ROAD, INTO SEA COW LAKE ROAD, RIGHT INTO NORTH COAST ROAD, INTO UMGENI ROAD AND CONTINUE AS PER(1.4) OR (1.5)BELOW, PICKING UP AND DROPPING OFF EN ROUTE

2206OA2206LS00049211 - 1.4 MTSHEBHENI TO DURBAN VIA NGOQOKAZI.

FROM THE STARTING POINT AT EMTSHEBHENI TAXI RANK ON MR25/MR93,ALONG MR93 AROUND THE CIRCLE, TURNING RIGHT INTO M27, ALONG M27, LEFT INTO MR93/M25, ALONG M25, INTO KWA-MASHU HIGHWAY(M25), TURN RIGHT INTO N2, ALONG THE N2, TURN LEFT INTO THE M21 (INANDA ROAD)OFF-RAMP, LEFT INTO M21, INTO SEA COW LAKE ROAD, RIGHT INTO NORTH COAST ROAD, INTO SOLDIER'S WAY AND PROCEED TO SOLDIER'S WAY ŤAXI RANK, ÓR RIGHT INTO LEOPOLD STREET, RIGHT INTO WARWICK AVENUE, INTO CENTÉNARY ROAD AND PROCEED TO CENTENARY ROAD



LGKZNG12-2019-JUN

REGION: ALL

Applicant: ☐ ZULU KHAYALAMI TOURS ID NO. 2010/049547/23
Association: NOT AVAILABLE 3)

Existing Licence Holder: NAIDOO C TRADE AS ZULU KHAYALAMI TOURS NAIDOO C TRADE AS ZULU KHAYALAMI TOURS ID NO. 6108130109080 5)

Type of application: RENEWAL AND NORMAL TRANSFER AND CONVERSION

Vehicle Type: OTHER 9)

11)

Region: UMGUNGUNDLOVU

Gazette Number: LGKZNG12-2019-JUN 2)

4) **Applicant Address:** 5 PALM ROAD TUGELA 4451

Existing Licence Holder Address: 6) P.O BOX 74

MANDINI

Operating Licence Number: 1302308 8)

1 X 13 (SEATED) + 0 (STANDING) 10)

KZPRERC2773412 - CHARTER SERVICES AND THEIR PERSONAL EFFECTS: FROM LOT 5 PALM ROAD,TUGELA, MANDINI TO PRE-ARRANGED PICK UP POINTS WITHIN THE PROVINCE OF KWAZULU NATAL AND FROM SUCH POINTS TO POINTS WITHIN THE REPUBLIC OF SOUTH AFRICA AND RETURN. 12.1



LGKZNG12-2019-JUN

REGION: ALL

Application Number: APP0112262 1)

3) Applicant: DIDINDUNA H BHENGU **ID NO.** 5404275228087

Association: NQETHO TAXI OWNERS ASSOCIATION

Existing Licence Holder: NOT APPLICABLE **ID NO.** NOT APPLICABLE 5)

Type of application: NEW OPERATING LICENCE 7)

Vehicle Type: MINIBUS TAXI 9)

Region: DURBAN WEST 11)

Gazette Number: LGKZNG12-2019-JUN 2)

Applicant Address: 4) P O BOX 12833 HILLCREST 3650

Existing Licence Holder Address: 6) NOT APPLICABLE

Operating Licence Number: LGKZN1503000037 8)

1 X 9-16 (SEATED) + 0 (STANDING) 10)

12.1 2206RK2206RK00052164 - KWANGCOLOSI/NQETHO TO DURBAN.

> FROM NGWELE ROAD TAXI RANK BECOMING FISCHER ROAD, THEN TURN RIGHT TO INANDA ROAD TOWARDS HILLCREST TAXI RANK AND DROP, TURN LEFT TO R103 OLD MAIN LEFT INTO M3, LEFT INTO M3, LEFT INTO SPINE ROAD, DROP OFF ONLY AT CALTEX GARAGE OPPOSITE PAVILLION, SHOPPING CENTRE, BACK INTO M3, LEFT INTO BEREA ROAD NORTH, INTO OLD DUTCH ROAD, DROP AND PICK UP, AND RETURN ALONG THE SAME ROUTE IN RESERVE

CONDITION/RESTRICTION:-RANK PERMITS FOR THE ABOVE ROUTE TO BE SUBMITTED BY EACH MEMBER.

12.2 21004R2206RK00049725 - KWANGCOLISI/NQETHO TO PINETOWN

FROM NGWELE ROAD BECOMING FISCHER ROAD, THEN TURN RIGHT TO INANDA ROAD TOWARDS HILLCREST TAXI RANK AND DROP, TURN LEFT TO R103 OLD MAIN ROAD, LEFT INTO M13 PASS EMBERTON, GILLITTS, MAYTIME, KLOOF, LEFT INTO OLD MAIN ROAD, TURN RIGHT TO ANDERSON ROAD TAXI RANK PINETOWN AND RETURN ALONG THE SAME ROUTE IN REVRSE.

2)

4)



GAZETTE

LGKZNG12-2019-JUN

REGION: ALL

Application Number: APP0112264 1)

Applicant: MS SHOZI 3) ID NO. 6103095765083

Association: NEWTOWN ABC TRANS MINIBUS OWNERS ASS.

Existing Licence Holder: NOT APPLICABLE 5)

ID NO. NOT APPLICABLE

6) **Existing Licence Holder Address:**

NOT APPLICABLE

Applicant Address:

BLOF36

MEREBANK DURBAN

Type of application: NEW OPERATING LICENCE

9) Vehicle Type: MINIBUS Region: GREATER NORTH

11)

Operating Licence Number: NOTAVAILABLE 8)

Gazette Number: LGKZNG12-2019-JUN

10) 1 X 15 (SEATED) + 0 (STANDING)

12.1 21004R2206OA00049229 - DURBAN METRO TO INANDA

5.1.SOLDIER'S WAY TAXI RANK

SOLDIER'S WAY TAXI RANK, INTO FIELD STREET, INTO ALBERT STREET, INTO UMGENI ROAD, ACROSS CONNAUGHT BRIDGE, INTO NORTH COAST ROAD; ONTO THE M25, INTO NTUZUMA ACCESS ROAD OFF-RAMP, LEFT INTO NTUZUMA ACCESS ROAD AND PROCEED ALONG ANY OF THE INNER CIRCLE ROUTES IN REVERSE.

FROM SOLDIERS WAY TAXI RANK, INTO FIELD STREET, LEFT INTO LEOPOLD STREET, INTO CANONGATE ROAD, INTO THE WESTERN FREEWAY (N3), ONTO THE N2, ALONG THE KWAMASHU HIGHWAY (M25), INTO NTUZUMA ACCESS ROAD OFF-RAMP, LEFT INTO NTUZUMA ACCESS ROAD AND PROCEED ALONG ANY OF THE INNER CIRCLE ROUTES IN REVERSE.

5.3. CENTENARY ROAD TAXI RANK

FROM CENTENARY ROAD TAXI RANK, INTO MARKET ROAD, LEFT INTO ALICE STREET, LEFT INTO ALBERT STREET, INTO UMGENI ROAD, INTO NORTH COAST ROAD, INTO THE M25, INTO NTUZUMA ACCESS ROAD OFF-RAMP, LEFT INTO NTUZUMA ACCESS ROAD, AND PROCEED ALONG ANY OF THE INNER CIRCLE ROUTES IN REVERSE.

5.4. CENTENARY ROAD TAXI RANK

FROM CENTENARY TAXI RANK, INTO MARKET ROAD, RIGHT INTO LEOPOLD STREET, INTO CANONGATE ROAD, INTO THE WESTERN FREEWAY (N3), INTO THE N2, ALONG THE N2, INTO KWAMASHU HIGHWAY (M25), INTO NTUZUMA ACCESS ROAD OFF-RAMP, LEFT INTO NTUZUMA ACCESS ROAD AND PROCEED ALONG ANY OF THE INNER ROUTES IN REVERSE.

12.2 2202HT2206OB00049224 - INANDA NU TO INANDA-GLEBE

> APPROVED ROUTES 1, 2, 3, 4,5 NEWTOWN ABC TRANS MINIBUS OWNERS ASSOCIATION ROUTE 1 1. INNER CIRCLE ROUTES WITHIN NEWTOWN A, B, & C, SOWETO & INANDA GLEBE A.FROM A TAXI RANK CORNER OF KING BHEKUZULU ROAD AND AN ACCESS ROAD TO NEWTOWN "A", LEFT INTO KING BHEKUZULU ROAD, TURN LEFT BEFORE THE MARKET, PROCEED ALONG THIS ROAD PARALLEL TO SOWETO, PROCEED UNTIL INTERSECTION WITH KING BHEKUZULU ROAD, PROCEED TO THE RANK CORNER OF KING BHEKUZULU ROAD AND THE ROAD TO INANDA NEWTOWN "A". "B. FROM THE RANK IN (1) ABOVE, LEFT INTO KING BHEKUZULU ROAD, PROCEED TURN LEFT "INTO KING BHEKUZULU ROAD, RIGHT INTO KING BHEKUZULU ROAD, LEFT INTO UNNAMED ROAD TO INANDA GLEBE. TURN LEFT AND PROCEED ALONG AN UNNAMED ROAD UNTIL INTERSECTION WITH SOWETO GROVE, LEFT INTO SOWETO GROVE, TURN RIGHT INTO KING BHEKUZULU DRIVE, ALONG SANDLWANA DRIVE INTO SIYAYA ROAD, LEFT INTO KING BHEKUZULU ROAD, RIGHT INTO KHOPHUKA GROVE, LEFT INTO PHAPHAMA AVENUE, PROCEED TURNING LEFT INTO PHAPHAMA AVENUE, INTO ACCESS ROAD, INTO SOWETO GROVE, RIGHT INTO SENZAKAHLE WALK, RIGHT INTO MASICEBE WAY AND PROCEED TURNING LEFT INTO SOWETO GROVE, THEN RIGHT INTO KING BHEKUZULU ROAD, LEFT INTO SANDLWANA DRIVE AND PROCEED AS PER ROUTE (B) ABOVE.

12.3

FROM A TAXI RANK CORNER OF KING BHEKUZULU ROAD NEWTOWN A LEFT INTO ITHENDELE DRIVE LEFT INTO NTUZUMA ACCESS RIGHT TO RAILWAY ROAD AND PROCEED TO BRIDGE CITY INTERMODAL FACILITY.

12.4 2206OA21004R00049226 - NEWTOWN TO DURBAN METRO

3. FROM ANY OF THE INNER CIRCLE ROUTE ABOVE TO DURBAN (AND RETURN AS PER ROUTES IN 5).

3.1. OLD NORTH COAST ROAD

NORTH COAST ROAD PASS CONNAUGHT BRIDGE INTO UMGENI ROAD, ALONG UMGENI ROAD INTO SOLDIERS WAY, SOLDIERS WAY TAXI RANK INTO FIELD STREET, LEOPOLD STREET, WARWICK AVENUE INTO CENTENARY ROAD TAXI RANK.

3.2. VIA SPAGHETTI JUNCTION.

N2 ON RAMP TO SPAGHETTI JUNCTION ALONG N3. INTO OLD DUTCH ROAD. LEFT INTO CENTENARY ROAD AND PROCEED TO CENTENARY ROAD TAXI RANK.

3.3. VIA POINT.

ALONG UMGENI ROAD, ARGYLE ROAD, BRICKHILL ROAD, POINT ROAD, BAY TERRACE, STANGER STREET, ORDNANCE ROAD, LEFT INTO SOLDIERS WAY, RIGHT INTO QUEENS STREET, RIGHT INTO FIELD STREET, RIGHT INTO SOLDIER'S WAY TAXI RANK.

(RESTRICTED FROM PICKING UP OR SETTING DOWN INTERMEDIATE PASSENGERS FROM ARGYLE ROAD TO ORDNANCE ROAD ON FORWARD AND RETURN JOURNEYS).



LGKZNG12-2019-JUN

REGION: ALL

2206OA21004R00049228 - INANDA NEWTOWN TO DURBAN METRO 12.5

ALONG ANY OF THE INNER CIRCLE ROUTES ABOVE, INTO AND ALONG THE M25, RIGHT INTO THE N2, INTO THE M19/ M21 OFF-RAMP, RIGHT INTO THE M19, INTO SHEPSTONE ROAD, OLD MAIN ROAD, ESCOM ROAD, SHEPSTONE ROAD, RIGHT INTO CROMPTON STREET, RIGHT INTO OLD MAIN ROAD, LEFT INTO ANDERSON ROAD AND PROCEED TO HILL STREET TAXI RANK AND RETURN ALONG THE SAME ROUTE IN REVERSE.

OLD MAIN ROAD, INTO RICHMOND ROAD, INTO TRAFFORD ROAD, HILLCLIMB ROAD, KHAYALAMI ROAD, CIRCUIT ROAD, MALCOLM ROAD, ALBERT ROAD, ALEXANDER ROAD TO WESTMED AND RETURN ALONG ALEXANDER ROAD, LEFT INTO RICHMOND ROAD, INTO OLD MAIN ROAD, RIGHT INTO ANDERSON ROAD AND PROCEED TO HILL STREET TAXI RANK AND RETURN ALONG THE SAME ROUTE IN REVERSE.

12.6 2206UG2206S900049225 - BESTER TO KWA-MASHU

FROM ANY OF THE ABOVE ROUTES TO THE FOLLWING DESTINATIONS BESTER'S TAXI RANK.

FROM ANY OF THE INNER CIRCLE ROUTES ABOVE, INTO KING BHEKUZULU ROAD, ALONG KING BHEKUZULU ROAD, LEFT INTO ITHENDELE DRIVE, LEFT INTO NTUZUMA ACCESS ROAD, RIGHT INTO THE ON-RAMP TO THE M25, RIGHT INTO BESTER'S TAXI RANK AND RETURN ALONG THE SAME ROUTE IN REVERSE.

2.2. KWAMASHU CROSS ROADS

FROM ANY OF THE INNER CIRCLE ROUTES ABOVE INTO M25, RIGHT PROCEEDING ALONG M25 ON-RAMP, INTO M25, LEFT INTO MALANDELA ROAD OFF-RAMP, RIGHT INTO MALANDELA ROAD, AND PROCEED TURNING RIGHT INTO KWAMASHU CROSSROADS TAXI RANK AND RETURN ALONG THE SAME ROUTE IN REVERSE.

2.3.KWAMASHU STATION

FROM ANY OF THE INNER CIRCLE ROUTES ABOVE INTO ITHENDELE ROAD INTO:

2.3.1NYALA ROAD, PROCEED ALONG NYALA ROAD, RIGHT INTO BHEJANE ROAD AND PROCEED TO KWAMASHU TAXI RANK AND RETURN ALONG THE SAME ROUTE IN REVERSE.

2.3.2. NYALA ROAD, LEFT INTO SIBISI ROAD, RIGHT INTO BHEJANE ROAD AND PROCEED TO KWAMASHU TAXI RANK AND RETURN ALONG THE SAME ROUTE IN REVERSE

12.7 NU2202HT2206OB00049224 - INANDA TO INANDA

APPROVED BOUTES 1 2 3 4 5

PROMA TAXI RANK CORNER OF KING BHEKUZULU ROAD AND AN ACCESS ROAD TO
NEWTOWN "A", LEFT INTO KING BHEKUZULU ROAD, TURN RIGHT PROCEEDING ALONG KING BHEKUZULU ROAD, TURN LEFT BEFORE THE MARKET,
PROCEED ALONG THIS ROAD PARALLEL TO SOWETO, PROCEED UNTIL INTERSECTION WITH KING BHEKUZULU ROAD, PROCEED TO THE RANK CORNER OF KING BHEKUZULU ROAD AND THE ROAD TO INANDA NEWTOWN "A".

FROM THE RANK IN (1) ABOVE, LEFT INTO KING BHEKUZULU ROAD, PROCEED TURN LEFT " INTO KING BHEKUZULU ROAD, RIGHT INTO KING BHEKUZULU ROAD, LEFT INTO UNNAMED ROAD TO INANDA GLEBE. TURN LEFT AND PROCEED ALONG AN UNNAMED ROAD UNTIL INTERSECTION WITH SOWETO GROVE, LEFT INTO SOWETO GROVE, TURN RIGHT INTO KING BHEKUZULU DRIVE, ALONG SANDLWANA DRIVE INTO SIYAYA ROAD, LEFT INTO KING BHEKÚZULU ROAD, RIGHT INTO KHÚPHUKA GROVE, LEFT INTO PHAPHAMA AVENUE, PROCEED TURNING LEFT INTO PHAPHAMA AVENUE, TURN RIGHT INTO M25....

FROM THE RANK CORNER OF KING BHEKUZULU ROAD AND THE ACCESS ROAD TO "NEWTOWN "A", TURN RIGHT INTO KING BHEKUZULU ROAD, RIGHT INTO AN ACCESS ROAD, LEFT INTO KING BHEKUZULU ROAD, LEFT INTO SANDLWANA DRIVE, ALONG SANDLWANA DRIVE, INTO SIYAYA ROAD, RIGHT INTO KING BHEKUZULU ROAD, LEFT INTO SINAMUVA DRIVE, RIGHT INTO SOMLANDELA DRIVE, RIGHT INTO AN UNNAMED ROAD, LEFT INTO ITHENDELE DRIVE, LEFT INTO NTUZUMA ACCESS ROAD, RIGHT INTO M25...

FROM A TAXI RANK CORNER OF KING BHEKUZULU ROAD AND ACCESS ROAD TO "NEWTOWN "A", RIGHT INTO KING BHEKUZULU ROAD, INTO ACCESS ROAD, INTO SOWETO GROVE, RIGHT INTO SENZAKAHLE WALK, RIGHT INTO MASICEBE WAY AND PROCEED TURNING LEFT INTO SOWETO GROVE, THEN RIGHT INTO KING BHEKUZULU ROAD, LEFT INTO SANDLWANA DRIVE AND PROCEED AS PER ROUTE (B) ABOVE

2)

4)

8)

10)



GAZETTE

LGKZNG12-2019-JUN

REGION: ALL

Operating Licence Number: LGKZN1303000018

1 X 14 (SEATED) + 0 (STANDING)

Gazette Number: LGKZNG12-2019-JUN

Applicant Address:

665 KINGSWAY ROAD

Application Number: APP0112270 1)

Applicant: QR MKHIZE 3) ID NO. 6611025518083

Association: CHESTERVILLE WESTVILLE TA

P O AMANZIMTOTI DURBAN KWA-ZULU NATLA

Existing Licence Holder: NOT APPLICABLE **Existing Licence Holder Address:** 5) 6) ID NO. NOT APPLICABLE NOT APPLICABLE

Type of application: NEW OPERATING LICENCE 7)

9) Vehicle Type: MINIBUS Region: DURBAN CENTRAL

11) 21004R21004R00047433 - CHESTERVILLE TO DURBAN 12.1

FROM CHESTERVILLE TOWNSHIP, CHESTERVILLE EXTENSION 1&2 TO DURBAN (TOMATOHALL TAXI RANK).

INWARD ROUTE:

FROM CHESTERVILLE, CHESTERVILLE EXTENSION 2, TURN INTO INGWENYA ROAD, INTO DENIS SHEPSTONE ROAD, INTO CHESTERVILLE EXTENSION 1, RETURN ALONG DENI SHEPTONE ROAD, TURN RIGHT INTO BOOTH ROAD, LEFT TO BELLAIR ROAD RIGHT INTO UMBILO RIGHT INTO FRANCOIS NOAD, TURN LEFT INTO UMBILO ROAD, TURN RIGHT INTO BEEA ROAD (LEFT INTO WARWICK AVENUE, RIGHT INTO ALICE STREET, RIGHT INTO SOLDIERS' WAY, RIGHT INTO PINE STREET) OR(LEFT INTO WEST STREET, TURN LEFT INTO ALICE STREET, TURN LEFT INTO PINE STREET) TURN LEFT INTO PINE STREET TURN LEFT TURN L RIGHT INTO RUSSELL STREET, TURN LEFT INTO LEOPOLD STREET, LEFT INTO MARKET ROAD RIGHT INTO SERVICE ROAD BEHIND THE ENGLISH MARKET, TO TOMATO HALL TAXI RANK AND RETURN AS FOLLOWS.

FROM WARWICK AVENUE (TOMATO HALL TAXI RANK) TURN LEFT INTO WEST STREET, TURN RIGHT INTO SYDNEY ROAD, TURN RIGHT INTO FRANCOIS ROAD, LEFT INTO BELLAIR ROAD RIGHT INTO BOOTH ROAD, TURN LEFT INTO DENIS SHEPSTONE INTO CHESTERVILLE EXTENSION AND RETURN ALONG DENIS SHEPSTONE ROAD, INTO NGWENYA ROAD, TURN LEFT INTO A ROAD LEADING TO CHESTERVILLE EXTENSION 2 AND PROCEED TO CHESTERVILLE TOWNSHIP

NB: NO PASSENGERS TO BE PICKED ALONG WEST STREET.

12.2 21004R21004R00047449 - DURBAN TO WESTVILLE PRISON

INWARD JOURNEY: FROM UNIVERSITY AVENUE TAXI RANK INTO WARWICK AVENUE LEFT INTO CANONGATE ROAD INTO THE WESTERN FREEWAY (N3), LEFT INTO AN OFF-RAMP INTO SPINE ROAD RIGHT INTO SPINE ROAD EXTENSION LEADING TO THE WESTVILLE PRISON TAXI RANK.

RETURN.

FROM WESTVILLE PRISON INTO SPINE ROAD LEFT INTO ON RAMP INTO THE WESTERN FREEWAY (N3)EASTBOUND, INTO OLD DUTCH ROAD, RIGHT INTO MARKET ROAD, RIGHT INTO SERVICE STATION ROAD BEHIND THE ENGLISH MARKET, RIGHT INTO AGAIN INTO SERVICE ROAD INTO UNIVERSITY AVENUE TAXI RANK

IN TERM OF SECTION 25(1)(C) THE PERMITS OF MEMBERS OF CHASTERVILLE WESTVILLE TAXI ASSOCIATION WHO ARE PERMITTED TO OPERATE THE DURBAN PAVILLION/WESTVILLE PRISON ROUTE AS AT20/11/2003 ARE AMENDED AS FOLLOWS:
2.1 THE ROUTE TO BE USED IS THAT AS GIVEN AS PER THE

2.1 THE ROULE TO BE OSED IS THAT AS GIVEN AS FER THE RECOMMENDATION OF ETHEKWINI MUNICIPALITY AND 2.2 THAT NO PICKING UP OR DROPPING AT THE PAVILLION SHOPPING CENTRE OR ON SPINE ROAD, IS PERMITTED UNTIL SUCH TIME AS THE ASSOCIATION IS AUTHORIZED TO RANK ON THE PAVILLION PROPERTY BY THE OWNER OF THE PAVILION COMPLEX.

2.3 THAT THE ASSOCIATION UTILIZES THE UNIVERSITY AVENUE TAXI

RANK.
THAT THIS DECISION IS REVIEWABLE BY THE BOARD AT THE STAGE WHEN THE ETHEKWINI MUNICIPALITY HAS MADE RECOMMENDATIONS ARE AS REGARDS THE NUMBERS OF VEHICLES NEEDED TO SATIFY THE COMMUTER DEMAND ON THE ROUTE.

12.3 21004R2206LS00047453 - CHESTERVILLE TO INKOSI ALBERT LUTHULI HOSPITAL

3 B: FROM CHESTERVILLE EXTENSION 1, 2 & 3 TO INKOSI ALBERT LUTHULI(CATO MANOR) HOSPITAL.

INWARD JOURNEY

FROM CHESTERVILLE EXTENSION 3 INTO CHESTERVILLE TOWNSHIP, INTO CHESTERVILLE EXTENSION 2 INTO NGWENYA ROAD, INTO DENNIS SHEPSTONE ROAD, INTO CHESTERVILLE EXTENSION 1, RETURN ALONG DENNIS SHEPSTONE, TURN RIGHT INTO BOOTH ROAD, RIGHT INTO BELLAIR ROAD TAXI RANK ON BELLAIR ROAD OPPOSITE INKOSI ALBERT LUTHULI (CATO MANOR) HOSPITAL.

RETORN.
FROM THE TAXI RANK ON BELLAIR ROAD OPPOSITE INKOSI ALBERT LUTHULI (CATO MANOR) HOSPITAL, RIGHT INTO BELLAIR ROAD, LEFT INTO
BOOTH ROAD, LEFT INTO DENNIS SHEPSTONE ROAD INTO CHESTERVILLE EXTENSION RETURN ALONG DENNIS SHEPSTONE ROAD INTO NGWENYA
ROAD, LEFT INTO ROAD LEADING TO CHESTERVILLE EXTENSION 2 INTO CHESTERVILLE TOWNSHIP THEN INTO CHESTERVILLE EXTENSION 3 TAXI RANK



LGKZNG12-2019-JUN

REGION: ALL

2206LS2206P900047456 - CHESTERVILLE TO DURBAN 12.4

PAGE 15 AND 18 STREET, TURN LEFT INTO LOPIDAIN
ROUTE 18
FROM CHERSTERVILLE EXTENSION 2, TURN INTO NGWENYA ROAD, INTO DENIS SHEPSTONE ROAD, INTO CHESTERVILLE EXTENSION1, RETURN ALONG DENNIS SHEPSTONE ROAD, TURN RIGHT INTO BOOTH ROAD, LEFT INTO BELLAIR ROAD RIGHT INTO UMBILO ROAD RIGHT INTO FRANCOIS ROAD, TURN LEFT INTO UMBILO ROAD, TURN RIGHT INTO BEREA ROAD (LEFT INTO WARWICK AVENUE RIGHT INTO ALICE STREET, RIGHT INTO SOLDIER WAY, RIGHT INTO PINE STREET. OR (LEFT INTO WEST STREET, TURN LEFT INTO ALIWAL STREET, TURN LEFT INTO PINE STREET), TURN RIGHT INTO RUSSELL STREET, TURN LEFT INTO LEOPOLD, LEFT INTO MARKET ROAD, RIGHT INTO SERVICE ROAD BEHIND THE ENGLISH MARKET TO TOMATO HALL TAXI AND RETLIEN TOMATO HALL TAXI AND RETURN.

FROM WARWICK AVENUE (TOMATO HALL TAXI RANK) TURN LEFT INTO WEST STREET, TURN RIGHT INTO SYDNEY ROAD, TURN RIGHT INTO FRANCOIS ROAD, LEFT INTO BELLAIR ROAD, RIGHT INTO BOOTH ROAD, TURN LEFT INTO DENNIS SHEPSTONE, INTO CHESTERVILLE EXTENSION AND RETURN ALONG DENNIS SHEPSTONE, INTO NGWENYA ROAD, TURN LEFT INTO A ROAD LEADING TO CHESTERVILLE EXTENSION 2 AND PROCEED TO

NB: NO PASSENGERS TO BE PICKED ALONG WEST STREET

2206KN2A6H1X00047435 - FROM CHESTERVILLE EXTENSION 1, 2 & 3 TO INKOSI ALBERT LUTHULI (CATO MANOR) HOSPITAL 12.5

INWARD JOURNEY:

FROM CHESTERVILLE EXTENSION 3 INTO CHESTERVILLE TOWNSHIP, INTO CHESTERVILLE EXTENSION 2 INTO NGWENYA ROAD, INTO DENNIS SHEPSTONE ROAD, INTO CHESTERVILLE EXTENSION 1 RETURN ALONG DENNIS SHEPSTONE TURN RIGHT INTO BOOTH ROAD, RIGHT INTO BELLAIR ROAD TAXI RANK ON BELLAIR ROAD OPPOSITE INKOSI ALBERT LUTHULI(CATO MANOR) HOSPITAL.

FROM THE TAXI RANK ON BELLAIR ROAD OPPOSITE INKOSI ALBERT LUTHULI (CATO MANOR) HOSPITAL, RIGHT INTO BELLAIR ROAD, LEFT INTO BOOTH ROAD, LEFT INTO DENNIS SHEPSTONE ROAD INTO CHESTERVILLE EXTENSION RETURN ALONG DENNIS SHEPSTONE ROAD INTO NGWENYA ROAD, LEFT INTO ROAD LEADING TO CHESTERVILLE EXTENSION 2 INTO CHESTERVILLE TOWNSHIP THEN INTO CHESTERVILLE EXTENSION 3 TAXI RANK



LGKZNG12-2019-JUN

REGION: ALL

1)	Application Number: APP0112277	2)	Gazette Number: LGKZNG12-2019-JUN
3)	Applicant: TN MBHELE ID NO. 5809200845088 Association: ZAMUKUKHANYA TAXI OWNERS ASSOCIATION	4)	Applicant Address: PRIVATE BAG 701 PORT SHEPSTONE
			4240
5)	Existing Licence Holder: BV MBHELE ID NO. 4812255768081	6)	Existing Licence Holder Address: P O BOX 2141 SARTAN ROAD KWAZULU NATAL KWA-ZULU NATAL 4250
7)	Type of application: DECEASED TRANSFER AND NEW OPERATING LICENCE	8)	Operating Licence Number: LKNKZN0110441
9)	Vehicle Type: MINIBUS TAXI	10)	1 X 9-16 (SEATED) + 0 (STANDING)
11)	Region: UGU-OGWINI	•	
12.1	22067A22067A00051981 - PORT SHEPSTONE TO MBOTSHE		
	FROM PORT SHEPSTONE APPROVED TAXI RANK INTO RYDER STREET TURN RIGHT INTO PORT SHEPSTONE OLD MAIN ROAD CR 107 AND PROCEED TO MBOTSHE AREA. OFF LOAD AND RETURN ALONG FORWARD ROUTE IN REVERSE.		
12.2	22067A22067A00051983 - PORT SHEPSTONE TO MGANKA		

FROM PORT SHEPSTONE APPROVED TAXI RANK INTO RYDER STREET TURN RIGHT INTO PORT SHEPSTONE OLD MAIN ROAD CR 107 PROCEED ALONG R107 AND PASS BHOBHOYI TURN LEFT INTO D1014 AND PROCEED TO MGANKA. OFF LOAD, LOAD AND RETURN ALONG FORWARD ROUTE IN REVERSE.



LGKZNG12-2019-JUN

REGION: ALL

Application Number: APP0112326 1)

Applicant: J SAYED ID NO. 6206075008083 Association: NOT AVAILABLE 3)

Existing Licence Holder: S NOHAR ID NO. 6912285207080 5)

Type of application: NORMAL TRANSFER 7)

9) Vehicle Type: MOTORCAR

Region: UMGUNGUNDLOVU 11)

Gazette Number: LGKZNG12-2019-JUN 2)

Applicant Address: 38 PLYMOTH RD PMBURG 4) 3201

Existing Licence Holder Address: 38 PIYMOUTH ROAD PMBURG

Operating Licence Number: LGKZN0404000225

1 X 4 (SEATED) + 0 (STANDING) 10)

KZPRERC2772040 - FROM LONGMARKERT STREET TAXI RANK NO.3 PIETERMARITZBURG TO POINTS WITHIN A RADIUS OF (15 FITEEN) KILOMETERS 12.1 THEREFROM AND RETURN TO LONGMARKERT STREET TAXI RANK NO 3 PIETERMARITZBURG.

8)



LGKZNG12-2019-JUN

REGION: ALL

Application Number: APP0112327 1)

Applicant: J SAYED ID NO. 6206075008083 Association: NOT AVAILABLE 3)

Existing Licence Holder: S NOHAR ID NO. 6912285207080 5)

Type of application: NORMAL TRANSFER 7)

Vehicle Type: MOTORCAR 9)

Region: UMGUNGUNDLOVU 11)

12.1

KZPRERC2772873 - FROM LONGMARKET STREET TAXI RANK IN PIETERMARITZBURG TO POINTS WITHIN A RADIUS OF 15 KILOMETERS THERE FROM

Gazette Number: LGKZNG12-2019-JUN 2)

Applicant Address: 38 PLYMOTH RD PMBURG 4) 3201

Existing Licence Holder Address: 38 PIYMOUTH ROAD 6) PMBURG

Operating Licence Number: LGKZN0404000226 8)

1 X 4 (SEATED) + 0 (STANDING) 10)



LGKZNG12-2019-JUN

REGION: ALL

1) Application Number: APP0112330

3) Applicant: J SAYED ID NO. 6206075008083 Association: NOT AVAILABLE

5) Existing Licence Holder: S NOHAR

ID NO. 6912285207080

7) Type of application: NORMAL TRANSFER

9) Vehicle Type: MOTORCAR

12.1

11) Region: UMGUNGUNDLOVU

2) Gazette Number: LGKZNG12-2019-JUN

4) Applicant Address: 38 PLYMOTH RD PMBURG 3201

6) Existing Licence Holder Address: 38 PIYMOUTH ROAD

PMBURG 3201

8) Operating Licence Number: LGKZN0404000223

10) 1 X 4 (SEATED) + 0 (STANDING)

KZPRERC2770472 - FROM LONGMARKET STREET TAXI RANK IN PIETERMARIZBURG TO POINTS WITHIN A RADIUS OF 15 (FIFTEEN) KILOMETRES THEREFROM AND RETURN TO LONGMARKERT STREET TAXI RANK IN PIETERMARITZBURG.
CASUALTRIPS:FROM LONGMARKET STREET TAXI RANK IN PIETERMARITZBURG TO POINTS WITHIN THE PROVINCE OF KWAZULUNATAL AND RETURN TO LONGMARKET STREET TAXI RANK IN PIETERMARITZBURG.



LGKZNG12-2019-JUN

REGION: ALL

Application Number: APP0112332 1)

Applicant: J SAYED ID NO. 6206075008083 Association: NOT AVAILABLE 3)

Existing Licence Holder: S NOHAR ID NO. 6912285207080 5)

7)

9) Vehicle Type: MOTORCAR

Region: UMGUNGUNDLOVU 11)

12.1

Type of application: NORMAL TRANSFER

KZPRERC2773804 - FROM RANKS STILL TO BE ALLOCATED IN PIETERMARITZBURG TO POINTS WITHIN A RADIUS OF (15 FITEEN) KILOMETERS THEREFROM AND RETURN TO RANK IN PIETERMARITZBURG.

Gazette Number: LGKZNG12-2019-JUN 2)

Applicant Address: 38 PLYMOTH RD PMBURG 4) 3201

Existing Licence Holder Address: 38 PIYMOUTH ROAD 6) PMBURG

Operating Licence Number: LGKZN0404000220 8)

1 X 4 (SEATED) + 0 (STANDING) 10)



LGKZNG12-2019-JUN

REGION: ALL

Application Number: APP0112337 1)

Applicant: FV DLADLA 3) ID NO. 6010140443089

Association: CALUZA TAXI ASSOCIATION

Existing Licence Holder: ML SITHOLE 5)

ID NO. 5605065901085

Gazette Number: LGKZNG12-2019-JUN 2)

Applicant Address: 4) P O BOX 80226 PIETERMARTZBURG KWA-ZULU NATAL

6) **Existing Licence Holder Address:**

P O BOX 1682 PIETERMARITZBURG KWAZULU-NATAL

7) Type of application: NORMAL TRANSFER Operating Licence Number: LGKZN0403001931 8)

1 X 15 (SEATED) + 0 (STANDING) Vehicle Type: MINIBUS 10)

Region: UMGUNGUNDLOVU 11)

9)

2206962100H300047670 - MBANJWA TO PIETERMARITZBURG FROM CALUZA 7 DIRECT TO PIETERMARITZBURG 12.1

22069B22069B00050846 - HAREWOOD / DAMBULA

INBOUND ORIGIN: HAREWOOD TERMINUS (KPE0050) TO PROFESSOR NYEMBEZI (SYMONS CENTRE) TAXI TERMINAL (KPC0093) FROM: C19, C9, CALUZA, MR7, MOSES MABHIDA (EDENDALE), LANGALIBALELE (LONGMARKET STREET), BOSHOFF STREET.

OUTBOUND ORIGIN: PROFESSOR NYEMBEZI (SYMONS CENTRE) TAXI TERMINAL (KPC0093) TO HAREWOOD TERMINUS (KPE050). FROM: PIETERMARITZ STREET, PINE STREET, EDENDALE, MR7, CALUZA, C9, C19.

ALTERNATIVE BOUTINGS

INBOUND: C19, C9, CALUZA, MR7, MOSES MABHIDA (EDENDALE), LANGALIBALELE (LONGMARKET STREET), RETIEF STREET, CHURCH STREET.

FROM: C19, C9, CALUZA, MR7, MOSES MABHIDA (EDENDALE), LANGALIBALELE (LONGMARKET STREET), RETIEF STREET, PIETERMARITZ STREET,

FROM: C19, C9, CALUZA, MR7, MOSES MABHIDA (EDENDALE), LANGALIBALELE (LONGMARKET STREET), RETIEF STREET, PIETERMARITZ STREET, SYMONS. CHURCH STREET, BOSHOFF STREET.

OUTROUND

FROM: PIETERMARITZ STREET, WEST STREET BUS / TAXI STATION, WEST STREET, JABU NDLOVU STREET, MOSES MABHIDA (EDENDALE), MR7, CALUZA, C9, C19

FROM: PIETERMARITZ STREET, WEST STREET BUS / TAXI STATION, WEST STREET, BURGER STREET, MOSES MABHIDA (EDENDALE), MR7, CALUZA,

FROM: PIETERMARITZ STREET, WEST STREET BUS / TAXI STATION, WEST STREET, PRINCE ALFRED STREET, CAMPSDRIFT, MOSES MABHIDA (EDENDALE), MR7, CALUZA, C9, C19.

12.3 2100H322069B00050847 - 2, MBANJWA

ORIGIN: MBANJWA TERMINUS (KPE0045)

DESTINATION: PROFESSOR NYÈMBEZI (SYMONS CENTRE) TAXI TERMINAL (KPC0093)

ROUTE: MBANJWA, CALUZA, MR7, MOSES MABHIDA (EDENDALE), LANGALIBALELE (LONGMARKET STREET), BOSHOFF STREET.

ORIGIN: PROFESSOR NYEMBEZI (SYMONS CENTRE) TAXI TERMINAL (KPC0093) MBANJWA TERMINUS (KPE0045). ROUTE: PIETERMARITZ STREET, PINE STREET, EDENDALE, MR7, CALÙZA, MBANJWA.

ALTERNATIVE ROUTINGS.

INBOUND: MBANJWA, CALUZA, MR7, MOSES MABHIDA (EDENDALE), LANGALIBALELE (LONGMARKET STREET), RETIEF STREET, CHURCH STREET. MBANJWA, CALUZA, MR7, MOSES MABHIDA (EDENDALE), LANGILABELELE (LONGMARKET STREET), RETIEF STREET, PIETERMARITZ STREET, BOURKE STREET CHURCH STREET

ANJWA, CALUZA, MR7, MOSES MABHIDA (EDENDALE), LANGALIBALELE (LONGMARKET STREET), RETIEF STREET, PIETERMARITZ STREET, SYMONS, CHURCH STREET, BOSHOFF STREET.

OUTBOUND: PIETERMARITZ STREET, WEST STREET BUS / TAXI STATION, WEST STREET, JABU NDLOVU STREET, MOSES MABHIDA (EDENDALE), MR7,

CALUZA, MBANJWA. PIETERMARITZ STREET, WEST STREET BUS / TAXI STATION, WEST STREET, BURGER STREET, MOSES MABHIDA (EDENDALE), MR7, CALUZA,

PIETERMARITZ STREET, WEST STREET BUS / TAXI STATION, WEST STREET, PRINCE ALFRED STREET, CAMPSDRIFT, MOSES MABHIDA (EDENDALE), MR7, CALUZA, MBANJWA



LGKZNG12-2019-JUN

REGION: ALL

Application Number: APP0112345 1)

Applicant: J SAYED ID NO. 6206075008083 Association: NOT AVAILABLE 3)

Existing Licence Holder: S NOHAR ID NO. 6912285207080 5)

Type of application: NORMAL TRANSFER 7)

9) Vehicle Type: MOTORCAR

12.1

Region: UMGUNGUNDLOVU 11)

Applicant Address: 38 PLYMOTH RD PMBURG

2)

4)

3201

Existing Licence Holder Address: 38 PIYMOUTH ROAD 6)

PMBURG

Operating Licence Number: LGKZN0404000224 8)

Gazette Number: LGKZNG12-2019-JUN

1 X 4 (SEATED) + 0 (STANDING) 10)

KZPRERC2771354 - FROM LONGMARKET STREET TAXI RANK NO.3 IN PIETERMARITZBURG TO POINTS WITHIN A RADIUS OF 30 (THIRTY) KILOMETRES THEREFROM AND RETURN TO LONGMARKET STREET TAXI RANK NO.3 IN PIETERMARITZBURG.



LGKZNG12-2019-JUN

REGION: ALL

1) Application Number: APP0112346

3) Applicant: J SAYED ID NO. 6206075008083 Association: NOT AVAILABLE

5) Existing Licence Holder: S NOHAR

ID NO. 6912285207080

7) Type of application: NORMAL TRANSFER

9) Vehicle Type: MOTORCAR

11) Region: UMGUNGUNDLOVU

2) Gazette Number: LGKZNG12-2019-JUN

4) Applicant Address: 38 PLYMOTH RD PMBURG 3201

6) Existing Licence Holder Address: 38 PIYMOUTH ROAD PMBURG

8) Operating Licence Number: LGKZN0404000222

10) 1 X 4 (SEATED) + 0 (STANDING)

12.1 KZPRERC2771403 - FROM LONGMARKET STREET TAXI RANK IN PIETERMARIZBURG TO POINTS WITHIN A RADIUS OF 15 (FIFTEEN) KILOMETRES THEREFROM AND RETURN TO LONGMARKET STREET TAXI RANK IN PIETERMARITZBURG.
CASUALTRIPS: FROM LONGMARKET STREET TAXI RANK IN PIETERMARITZBURG TO POINTS WITHIN THE PROVINCE OF KWAZULUNATAL AND RETURN TO LONGMARKET STREET TAXI RANK IN PIETERMARITZBURG.



LGKZNG12-2019-JUN

REGION: ALL

Operating Licence Number: LKNKZN017385

Application Number: APP0112347 1)

> Applicant: SE MATHONSI ID NO. 9005245770086

Association: PMBURG LONG DISTANCE TAXI ASSOCIATION

Existing Licence Holder: ZV MATHONSI 5)

ID NO. 6505185387083

Gazette Number: LGKZNG12-2019-JUN 2)

Applicant Address: 4) 125 PINE STREET **PMBURG** 3201

Existing Licence Holder Address: 6)

341 CHURCH STREET PIETERMARITZBURG KWAZULU-NATAL KWA-ZULU NATAL

Type of application: DECEASED TRANSFER AND NEW OPERATING 7)

3)

Vehicle Type: MINIBUS TAXI 10) 1 X 9-16 (SEATED) + 0 (STANDING) 9)

Region: UMGUNGUNDLOVU 11)

22068T22068T00049533 - PIETERMARITZBURG TO DURBAN 12.1

FROM CHURCH ST RANK NO. 3 INTO OLD MARKET ST, INTO HENRIETTA ST, RIGHT INTO JABU NDLOVU ST, LEFT INTO CHIEF ALBERT LUTHULI ST, INTO ALAN PATON ST ONTO N3, INTO OLD DUTCH RD, TO ALICE ST RANK DBN.

ALTERNATIVE OUTBOUND ROUTE: FROM CHURCH ST RANK NO. 3 INTO OLD MARKET ST, INTO HENRIETTA ST, RIGHT INTO JABU NDLOVU ST, LEFT INTO CHIEF ALBERT LUTHULI ST, INTO ALAN PATON ST ONTO N3, ONTO M13, INTO OLD MAIN RD PINETOWN, DROP OFF PASSENGERS AT APPROVED RANK ON OLD MAIN RD IN PINETOWN, NO PICKING UP, FOLLOW OLD MAIN RD ONTO N3, INTO OLD DUTCH RD INTO ALICE STREET RANK DURBAN. INBOUND ROUTE: FROM ALICE STREET RANK DURBAN DIRECTLY ONTO N3 TAKE OFF RAMP AT BHAMBATHA RD (OLD GREYTOWN RD), INTO CHURCH ST, RIGHT INTO EAST ST, LEFT INTO PIETERMARITZ ST, LEFT INTO CHURCH ST, RIGHT INTO CHURCH ST, RIGHT INTO OLD MARKET TO CHURCH ST, RIGHT INTO LANGALIBALELE ST, INTO OLD MARKET TO CHURCH ST, RIGHT INTO LANGALIBALELE ST, INTO OLD MARKET TO CHURCH ST, RIGHT INTO LANGALIBALELE ST, INTO OLD MARKET TO CHURCH ST, RIGHT INTO LANGALIBALELE ST, INTO OLD MARKET TO CHURCH ST, RIGHT INTO LANGALIBALELE ST, INTO OLD MARKET TO CHURCH ST. ST RANK NO 3.

12.2 2100GG2207XJ10049536 - PIETERMARITZBURG - EMPANGENI (ASSOCIATION RESTRICTION: MAXIMUM 6 VEHICLES PER DAY)

OUTBOUND ROUTE: FROM CHURCH ST RANK NO. 3 INTO OLD MARKET ST, INTO HENRIETTA ST, RIGHT INTO JABU NDLOVU ST, LEFT INTO CHIEF ALBERT LUTHULI ST, INTO ALAN PATON ST ONTO N3, ONTO N2 TAKE OFF RAMP AT MAIN RD (R34) EMPANGENI TO APPROVED TAXI RANK AT

INBOUND ROUTE: FROM APPROVED TAXI RANK AT EMPANGENI DIRECTLY ONTO MAIN RD (R34) ONTO N2 ONTO N3 TAKE OFF RAMP AT BHAMBATHA RD (OLD GREYTOWN RD), INTO CHURCH ST, RIGHT INTO EAST ST, LEFT INTO PIETERMARITZ ST LEFT INTO BOSHOFF ST RIGHT INTO CHURCH ST, RIGHT INTO TOTO ST, LEFT INTO PIETERMARITZ ST, LEFT INTO PINE ST LEFT INTO CHURCH ST, RIGHT INTO WEST ST, LEFT INTO LANGALIBALELE ST, INTO OLD MARKET TO CHURCH ST RANK NO 3.

12.3 2100GG2100HE10049538 - PIETERMARITZBURG - PORT SHEPSTONE (ASSOCIATION LIMIT: MAXIMUM 8 VEHICLES PER DAY)

FROM CHURCH ST RANK NO. 3 INTO OLD MARKET ST, INTO HENRIETTA ST, RIGHT INTO JABU NDLOVU ST, LEFT INTO CHIEF ALBERT LUTHULI ST, INTO ALAN PATON ST ONTO N3, ONTO N2 SOUTH BOUND, TAKE OFF RAMP AT ORIBI TOLL PLAZA ONTO MAIN RD TO APPROVED TAXI RANK IN PORT SHEPSTONE, NO PICK UP AND RETURN TO PIETERMARITZBURG EMPTY.

SHEPSTONE, NO PICK UP AND HETURN TO PIE LEHMARTIZBURG EMPTY.
INBOUND ROUTE: FROM APPROVED TAXI RANK IN PORT SHEPSTONE NO PICK UP ONTO MAIN RD TO N2 NORTH BOUND AT ORIBI TOLL PLAZA, ONTO
N3, TAKE OFF RAMP AT BHAMBATHA RD (OLD GREYTOWN RD), INTO CHURCH ST, RIGHT INTO EAST ST, LEFT INTO PIETERMARITZ ST LEFT INTO
BOSHOFF ST RIGHT INTO CHURCH ST, RIGHT INTO OTTO ST, LEFT INTO PIETERMARITZ ST, LEFT INTO PINE ST, LEFT INTO CHURCH ST, RIGHT INTO
WEST ST, LEFT INTO LANGALIBALELE ST, INTO OLD MARKET TO CHURCH ST RANK NO 3.

2100GG2209WC10049539 - PIETERMARITZBURG - ISIPINGO (ASSOCIATION LIMIT: MAXIMUM 10 VEHICLE PER DAY) 12.4

FROM CHURCH ST RANK NO. 3 INTO OLD MARKET ST, INTO HENRIETTA ST, RIGHT INTO JABU NDLOVU ST, LEFT INTO CHIEF ALBERT LUTHULI ST, INTO ALAN PATON ST ONTO N3, ONTO N2 SOUTH BOUND, TAKE OFF AMP AT R102 PROSPECTON RD, TO APPROVED TAXI RANK AT ISIPINGO. INBOUND ROUTE: FROM APPROVED TAXI RANK AT ISIPINGO ONTO PROSPECTON ROAD ONTO N2 NORTH BOUND, ONTO N3, TAKE OFF RAMP AT BHAMBATHA RD (OLD GREYTOWN RD), INTO CHURCH ST, RIGHT INTO EAST ST, LEFT INTO PIETERMARITZ ST INTO LEFT INTO BOSHOFF ST RIGHT INTO CHURCH ST, RIGHT INTO OTTO ST, LEFT INTO PIETERMARITZ ST, LEFT INTO PINE ST, LEFT INTO CHURCH ST, RIGHT INTO WEST ST, LEFT INTO LANGALIBALELE ST, INTO OLD MARKET TO CHURCH ST RANK NO 3.

2100GG21009Z10049540 - PIETERMARITZBURG - KOKSTAD (ASSOCIATION LIMIT: MAXIMUM 15 VEHICLES PER DAY) 12.5

OUTBOUND ROUTE: FROM CHURCH ST RANK NO. 3 INTO OLD MARKET ST. INTO HENRIETTA ST. RIGHT INTO JABU NDLOVU ST. LEFT INTO CHIEF ALBERT LUTHULI ST, INTO ALAN PATON ST, LEFT INTO ALEXANDRA RD, ONTO RICHMOND RD ONTO R56, N2 SOUTH BOUND, TO APPROVED TAXI RANK IN KOKSTAD.

INBOUND ROUTE: FROM APPROVED TAXI RANK IN KOKSTAD ONTO N2 NORTH BOUND, ONTO R 56 ONTO RICHMOND RD, INTO ALEXANDRA RD, LEFT INTO CAMPS DRIFT RD, RIGHT ONTO EDENDALE RD, RIGHT INTO CHURCH ST, RIGHT INTO WEST ST, LEFT INTO LANGALIBALELE ST, LEFT INTO RETIEF ST, LEFT INTO CHURCH ST TO CHURCH ST RANK NO 3

12.6 2100GG3100LL10049541 - PIETERMARITZBURG - UMZIMKHULU (ASSOCIATION LIMIT: MAXIMUM 8 VEHICLES PER DAY)

OUTBOUND ROUTE

FROM CHURCH ST RANK NO. 3 INTO OLD MARKET ST, INTO HENRIETTA ST, RIGHT INTO JABU NDLOVU ST, LEFT INTO CHIEF ALBERT LUTHULI ST, INTO ALAN PATON ST, LEFT INTO ALEXANDRA RD, ONTO RICHMOND RD ONTO R56, TO APPROVED TAXI RANK AT UMZIMKHULU. INBOUND ROUTE: FROM APPROVED TAXI RANK AT UMZIMKHULU ONTO R 56 ONTO RICHMOND RD, INTO ALEXANDRA RD, LEFT INTO CAMPS DRIFT RD, RIGHT ONTO EDENDALE RD, RIGHT INTO CHURCH ST, RIGHT INTO WEST ST, LEFT INTO LANGALIBALELE ST, LEFT INTO RETIEF ST LEFT INTO CHURCH ST TO CHURCH ST RANK NO 3.

2100GG21008Q10049542 - PIETERMARITZBURG - IXOPO (ASSOCIATION LIMIT: MAXIMUM 20 VEHICLES PER DAY) 12.7

FROM CHURCH ST RANK NO. 3 INTO OLD MARKET ST, INTO HENRIETTA ST, RIGHT INTO JABU NDLOVU ST, LEFT INTO CHIEF ALBERT LUTHULI ST, INTO ALAN PATON ST, LEFT INTO ALEXANDRA RD, ONTO RICHMOND RD ONTO R56, TO APPROVED TAXI RANK AT IXOPO.
INBOUND ROUTE: FROM APPROVED TAXI RANK AT IXOPO ONTO R 56 ONTO RICHMOND RD, INTO ALEXANDRA RD, LEFT INTO CAMPS DRIFT RD, RIGHT ONTO EDENDALE RD, RIGHT INTO CHURCH ST, RIGHT INTO WEST ST, LEFT INTO LANGALIBALELE ST, LEFT INTO RETIEF ST LEFT INTO CHURCH ST TO CHURCH ST RANK NO 3.



12.8	2100GG2100l910049543 - PIETERMARITZBURG - RICHMOND (ASSOCIATION LIMIT: MAXIMUM 18 VEHICLES PER DAY)
	OUTBOUND ROUTE: FROM CHURCH ST RANK NO. 3 INTO OLD MARKET ST, INTO HENRIETTA ST, RIGHT INTO JABU NDLOVU ST, LEFT INTO CHIEF ALBERT LUTHULI ST, INTO ALAN PATON ST, LEFT INTO ALEXANDRA RD, ONTO RICHMOND RD ONTO R56, TO APPROVED TAXI RANK AT RICHMOND. INBOUND ROUTE: FROM APPROVED TAXI RANK AT RICHMOND ONTO R 56 ONTO RICHMOND RD, INTO ALEXANDRA RD, LEFT INTO CAMPS DRIFT RD, RIGHT ONTO EDENDALE RD, RIGHT INTO CHURCH ST, RIGHT INTO WEST ST, LEFT INTO LANGALIBALELE ST, LEFT INTO RETIEF ST LEFT INTO CHURCH ST TO CHURCH ST RANK NO 3.
12.9	2100GG2100F510049544 - PIETERMARITZBURG - NEWCASTLE (ASSOCIATION LIMIT: 15 VEHICLES PER DAY) OUTBOUND ROUTE: FROM CHURCH ST RANK NO 1. ONTO CHURCH ST, RIGHT INTO WEST ST, RIGHT INTO VICTORIA RD, LEFT INTO CHATTERTON RD, INTO TOWN BUSH RD ONTO N3 NORTH BOUND ONTO N11 TO APPROVED TAXI RANK AT NEWCASTLE. INBOUND ROUTE: FROM APPROVED TAXI RANK AT NEWCASTLE ONTO N11, ONTO N3 SOUTH BOUND INTO OFF RAMP AT BHAMBATHA RD (GREYTOWN RD), INTO CHURCH ST, RIGHT INTO OTTO ST, LEFT INTO PIETERMARITZ ST, INTO PINE ST TO CHURCH ST RANK NO 1.
12.10	2100GG2100BF10049545 - PIETERMARITZBURG - LADYSMITH (ASSOCIATION LIMIT: 15 VEHICLES PER DAY)
	OUTBOUND ROUTE: FROM CHURCH ST RANK NO 1. ONTO CHURCH ST, RIGHT INTO WEST ST, RIGHT INTO VICTORIA RD, LEFT INTO CHATTERTON RD, INTO TOWN BUSH RD ONTO N3 NORTH BOUND ONTO N11 TO APPROVED TAXI RANK AT LADYSMITH. INBOUND ROUTE: FROM APPROVED TAXI RANK AT LADYSMITH ONTO N11 ONTO N3 SOUTH BOUND, ONTO OFF RAMP AT BHAMBATHA RD (GREYTOWN RD), INTO CHURCH ST, RIGHT INTO OTTO ST, LEFT INTO PIETERMARITZ ST, INTO PINE ST TO CHURCH ST RANK NO 1.
12.11	2100GG2100BF10049546 - PIETERMARITZBURG - ESTCOURT (ASSOCIATION LIMIT: 11 VEHICLES PER DAY)
	OUTBOUND ROUTE: FROM CHURCH ST RANK NO 1. ONTO CHURCH ST, RIGHT INTO WEST ST, RIGHT INTO VICTORIA RD, LEFT INTO CHATTERTON RD, INTO TOWN BUSH RD ONTO N3 NORTH BOUND, OFF RAMP AT ESTCOURT SOUTH, ONTO R103 TO APPROVED TAXI RANK AT ESTCOURT.
	INBOUND ROUTE: FROM APPROVED TAXI RANK AT ESTCOURT ONTO R 103 ONTO N3 SOUTH BOUND AT ESCOURT SOUTH ON RAMP, ONTO OFF RAMP AT BHAMBATHA RD (GREYTOWN RD), INTO CHURCH ST, RIGHT INTO OTTO ST, LEFT INTO PIETERMARITZ ST, INTO PINE ST TO CHURCH ST RANK NO 1.
12.12	2100GG21001910049547 - PIETERMARITZBURG - BERGVILLE (ASSOCIATION LIMIT: MAXIMUM 6 VEHICLES PER DAY)
	OUTBOUND ROUTE: FROM CHURCH ST RANK NO 1. ONTO CHURCH ST, RIGHT INTO WEST ST, RIGHT INTO VICTORIA RD, LEFT INTO CHATTERTON RD, INTO TOWN BUSH RD ONTO N3 NORTH BOUND, ONTO R74 TO APPROVED TAXI RANK AT BERGVILLE, NO PICK UP AND RETURN TO PIETERMARITZBURG EMPTY.
	INBOUND ROUTE: FROM APPROVED TAXI RANK AT BERGVILLE NO PICK UP ONTO R74 ONTO N3 SOUTH BOUND ONTO OFF RAMP AT BHAMBATHA RD (GREYTOWN RD), INTO CHURCH ST, RIGHT INTO OTTO ST, LEFT INTO PIETERMARITZ ST, INTO PINE ST TO CHURCH ST RANK NO 1.
12.13	2100GG2100LP10049550 - PIETERMARITZBURG - UNDERBERG VIA BULWER (ASSOCIATION LIMIT: MAXIMUM 12 VEHICLES PER DAY)
	OUTBOUND ROUTE: FROM CHURCH ST TERMINAL NO 1 ONTO CHURCH ST, LEFT ONTO KEAT ST, INTO EDENDALE RD INTO MR 7, LEFT INTO R 617 DROP OFF AT APPROVED TAXI RANK IN BULWER CONTINUE ON R617 TO APPROVED TAXI RANK IN UNDERBURG.
	INBOUND ROUTE: FROM APPROVED TAXI RANK IN UNDERBURG ONTO R 617 TO APPROVED TAXI RANK AT BULWER. NO DROP OFF, ONLY PICK UP AT BULWER TAXI RANK, PROCEED ALONG R 617, LEFT INTO MR7 INTO EDENDALE RD, RIGHT INTO CHURCH ST, LEFT INTO EAST ST, LEFT INTO PIETERMARITZ ST, LEFT INTO PINE ST TO CHURCH ST TERMINAL NO 1.
12.14	2100GG2100D510049551 - PIETERMARITZBURG - MATATIELE (ASSOCIATION LIMIT: MAXIMUM 20 VEHICLES PER DAY)
	OUTBOUND ROUTE: FROM CHURCH ST RANK NO. 2 ONTO CHURCH ST, LEFT INTO KEAT ST, INTO EDENDALE RD, LEFT INTO CAMPS DRIFT RD, RIGHT INTO ALEXANDRA RD, INTO RICHMOND RD, INTO R 56 INTO N2 BACK ONTO R 56 TO APPROVED TAXI RANK AT MATATIELE. INBOUND ROUTE: FROM APPROVED TAXI RANK AT MATATIELE ONTO R 56 ONTO N2 ONTOR 56 INTO RICHMOND RD, INTO ALEXANDRA RD, LEFT INTO CAMPS DRIFT RD, RIGHT INTO EDENDALE RD, RIGHT INTO CHURCH ST, RIGHT INTO LANGILEBALELE LEFT INTO OLD MARKET LEFT INTO CHURCH ST, RIGHT INTO OTTO ST, LEFT INTO PIETERMARITZ ST, LEFT INTO PINE ST, TO CHURCH ST RANK NO 2.
12.15	2100GG21006S10049552 - PIETERMARITZBURG - GREYTOWN (ASSOCIATION LIMIT: 25 VEHICLES PER DAY)
	OUTBOUND ROUTE: FROM DORPSPRUIT TAXI TERMINAL ONTO BHAMBATHA RD ONTO R33 TO APPROVED TAXI RANK IN GREYTOWN.
	INBOUND ROUTE: FROM APPROVED TAXI RANK IN GREYTOWN ONTO R33 ONTO BHAMBATHA RD INTO CHURCH ST, LEFT INTO WEST ST LEFT INTO LANGALIBALELE ST LEFT INTO EAST ST, RIGHT INTO CHURCH ST, INTO BHAMBATHA RD TO DORPSPRUIT TAXI TERMINAL.
12.16	2100GG2207KA10049555 - PIETERMARITZBURG - KRANSKOP (ASSOCIATION LIMIT: MAXIMUM 10 VEHICLES PER DAY)
	OUTBOUND ROUTE: FROM DORPSPRUIT TAXI TERMINAL ONTO BHAMBATHA RD ONTO R33 ONTO R74 TO APPROVED TAXI RANK IN KRANSKOP.
	INBOUND ROUTE: FROM APPROVED TAXI RANK IN KRANSKOP ONTO R74 ONTO R33 ONTO BHAMBATHA RD INTO CHURCH ST, LEFT INTO WEST ST LEFT INTO LANGALIBALELE ST LEFT INTO EAST ST, RIGHT INTO CHURCH ST, INTO BHAMBATHA RD TO DORPSPRUIT TAXI TERMINAL.
12.17	2100GG22068T00049557 - PIETERMARITZBURG - NEW HANOVER (ASSOCIATION LIMIT: MAXIMUM 10 VEHICLES PER DAY)
	OUTBOUND ROUTE: FROM DORPSPRUIT TAXI TERMINAL ONTO BHAMBATHA RD ONTO R33 TO APPROVED TAXI RANK AT NEW HANOVER, NO PICK UP OF PASSENGERS AND RETURN TO PIETERMARITZBURG EMPTY.
	INBOUND ROUTE: FROM APPROVED TAXI RANK IN NEW HANOVER NO PICK UP PASSENGERS ONTO R33 ONTO BHAMBATHA RD INTO CHURCH ST, LEFT INTO WEST ST LEFT INTO LANGALIBALELE ST LEFT INTO EAST ST, RIGHT INTO CHURCH ST, INTO BHAMBATHA RD TO DORPSPRUIT TAXI TERMINAL.
12.18	2100GG2100E710049559 - PIETERMARITZBURG - MOOI RIVER (ASSOCIATION LIMIT: MAXIMUM 10 VEHICLES PER DAY)
	OUTBOUND ROUTE: FROM DORPSRUIT TAXI TERMINAL ONTO BHAMBATHA RD ONTO N3 NORTHBOUND TO APPROVED TAXI RANK AT MOOI RIVER.
	INBOUND ROUTE: FROM APPROVED TAXI RANK AT MOOI RIVER ONTO N3 SOUTHBOUND TO BHAMBATHA RD INTO CHURCH ST, RIGHT INTO OTTO ST, LEFT INTO PINE ST, LEFT INTO CHURCH ST, RIGHT INTO WEST ST, LEFT INTO LANGALIBALELE ST LEFT INTO EAST ST, RIGHT INTO CHURCH ST TO DORPSPRUIT TAXI TERMINAL.



LGKZNG12-2019-JUN REGION: ALL

12.19 2100GG3100LI10049560 - PIETERMARITZBURG - UMTATA

OUTBOUND ROUTE:

FROM CHURCH ST RANK NO. 3 INTO OLD MARKET ST, INTO HENRIETTA ST, RIGHT INTO JABU NDLOVU ST, LEFT INTO CHIEF ALBERT LUTHULI ST, INTO ALAN PATON ST, LEFT INTO ALEXANDRA RD, ONTO RICHMOND RD ONTO R56, N2 SOUTH BOUND, TO APPROVED TAXI RANK AT UMTATA.

INBOLIND BOLITE

FROM APPROVED TAXI RANK AT UMTATA ONTO N2 NORTH BOUND, ONTO R56 ONTO RICHMOND RD, INTO ALEXANDRA RD, LEFT INTO CAMPS DRIFT RD, RIGHT ONTO EDENDALE RD, RIGHT INTO CHURCH ST, RIGHT INTO WEST ST, LEFT INTO LANGALIBALELE ST, LEFT INTO RETIEF ST LEFT INTO CHURCH ST TO CHURCH ST RANK NO 3.

12.20 2100GG2100GG00049562 - PIETERMARITZBURG – HARRISMITH

OUTBOUND ROUTE

FROM CHURCH ST RANK NO 1. ONTO CHURCH ST, RIGHT INTO WEST ST, RIGHT INTO VICTORIA RD, LEFT INTO CHATTERTON RD, INTO TOWN BUSH RD ONTO N3 NORTH BOUND, TO APPROVED TAXI RANK AT HARRISMITH, NO PICK UP OF PASSENGERS AND RETURN TO PIETERMARITZBURG EMPTY.

INBOUND ROUTE

FROM APPROVED TAXI RANK AT HARRISMITH (NO PICK UP OF PASSENGERS) ONTO N3 SOUTH BOUND ONTO OFF RAMP AT BHAMBATHA RD (GREYTOWN RD), INTO CHURCH ST, RIGHT INTO OTTO ST, LEFT INTO PIETERMARITZ ST, INTO PINE ST TO CHURCH ST RANK NO 1.

12.21 2100GG2100GG00049565 - APPLICABLE TO ALL ROUTES - NO DROPPING OFF EN ROUTE UNLESS SCONDITIONS/RESTRICTIONS

PASSENGERS MAY BE PICKED UP AND/OR SET DOWN ONLY AT DESIGNATED TAXI RANK OR TAXI STOP, WHICH SHALL EXCLUDE BUS STOPS.

ENTRY OR RANKING ON PRIVATE PROPERTY IS NOT PERMITTED WITHOUT PERMISSION OF THE LANDLORD, A COPY OF WHICH MUST BE SUPPLIED TO THE BOARD BEFORE ISSUE OPERATING LICENSE.

WITHOUT HAVING ENTERED INTO AN AGREEMENT WITH OTHER OPERATORS ON A COMMON ROUTE, AS CONTEMPLATED BY SECTION 88 (2) (B) OF ACT 22 OF 2000, THE PICKING UP OR SETTING DOWN OF PASSENGERS ON SUCH ROUTE IS NOT PERMITTED. A COPY OF SUCH AGREEMENT MUST BE SUPPLIED TO THE BOARD.

AT RANKS, WHETHER ON -STREET OR OFF-STREET, ONLY THE TAXIS THAT CAN BE ACCOMMODATED IN THE DEMARCATED AREA MAY OCCUPY THE RANK, EXCESS VEHICLES MUST HOLD ELSEWHERE AT DESIGNATED HOLDING AREAS.

RANK PERMITS OR LETTERS OF AUTHORITY MUST BE PRODUCED IN RESPECT OF ALL RANKS IN MUNICIPAL ARREARS, IN PARTICULAR MAJOR TOWNS AND CITIES.

THE ALLOCATION OF ANY ROUTE OR PORTION OF A ROUTE IS SUBJECT TO THE CONDITION THAT IT HAS BEEN APPROVED AND ALLOCATED IN GOOD FAITH AND THAT SUCH ROUTE WILL, OR HAS CAUSED CONFLICT DUE TO IT HAVING BEEN APPROVED BASED ON INCORRECT OR FALSE INFORMATION SUPPLIED TO THE BOARD OR AS A RESULT OF AN ERROR. IN SUCH INSTANCE THE OPERATING LICENSE MUST BE RETURNED TO THE BOARD FOR CORRECTION.

THE VEHICLE MUST BE COVERED BY MOTOR VEHICLE INSURANCE AS WELL AS PERSONAL LIABILITY INSURANCE.

PECIFIED

1)

3)



GAZETTE

LGKZNG12-2019-JUN

REGION: ALL

Application Number: APP0112354

Applicant: S MPUNZANA ID NO. 5803045830082

Association: PIESANG RIVER TRANSPORT SERVICES

5) Existing Licence Holder: NOT APPLICABLE

ID NO. NOT APPLICABLE

7) Type of application: NEW OPERATING LICENCE

9) Vehicle Type: MINIBUS TAXI

11) Region: GREATER NORTH

2) Gazette Number: LGKZNG12-2019-JUN

4) Applicant Address:

F931 KWAMASHU 4059

6) Existing Licence Holder Address:

NOT APPLICABLE

8) Operating Licence Number: LKNKZN0117294

10) 1 X 9-16 (SEATED) + 0 (STANDING)

12.1 2206LS2206LS00054209 - UMDLOTI TO DURBAN

FROM APPROVED RANK ON M27 (PREVIOUSLY ROAD 96) AT CALTEX GARAGE, M27 TO AN ON-RAMP M4 SOUTH, LEFT M4 SOUTH UMHLANGA ROCKS DRIVE, LIGHTHOUSE ROAD, LEFT TANNAGER WAY, LAGOON DRIVE, LIGHTHOUSE ROAD ON-RAMP M4 SOUTH TO DURBAN, RIGHT ORDINANCE ROAD, BECOMING LEOPOLD STREET, RIGHT WARWICK AVENUE, RIGHT ALICE STREET, RIGHT GREY STREET, PRINCE EDWARD STREET TAXI RANK AND RETURN, LEFT FIELD STREET, RIGHT OLD FORT ROAD, LEFT M4, HENCE ALONG THE SAME WAY IN THE REVERSE DIRECTION.

12.2 2206LS2206LS00054210 - WATERLOO TO DURBAN

A) FROM AN APPROVED RANK IN CROCODILE ROAD, BAT ROAD, WOODPECKER ROAD, STIFANOT ROAD 20214, PYTHON ROAD, WOODPECKER ROAD TO ROAD M27, M24 OFF RAMP SOUTH ALONG M4, INTO STANGER STREET, RIGHT INTO ORDINANCE ROAD, INTO LEOPOLD STREET, RIGHT INTO ALICE STREET, RIGHT INTO GREY STREET, LEFT INTO PRINCE EDWARD STREET TAXI RANK.

B) FROM APPROVED TAXI RANK MDENI ROAD, CROCODILE ROAD TO ROAD 20250, LOVISA ROAD, ROAD 20214, STIFANOT ROAD, ROAD 20114, LILLY ROAD 20113; LEMON ROAD 2028, CROCODILE ROAD, PLUM STREET 20108, ON M27 TO M4 OFF – RAMP SOUTH ALONG M4 TO -FIRST ALTERNATIVE.

UMHLANGA ROCKS OFF-RAMP LEFT UMHLANGA ROCKS DRIVE, BECOMING LIGHTHOUSE ROAD, TANNAGER WAY, LAGOON DRIVE, LIGHTHOUSE ROAD M4 SOUTH.

SECOND ALTERNATIVE.

M4 OFF-RAMP TO LA LUCIA MALL, LEFT INTO LINK ROAD, LEFT ARMSTRONG AVENUE, AND TURN AROUND AT THE TAXI RANK ON ARMSTRONG AVENUE, RIGHT LINK ROAD, RIGHT RODGE ROAD TO M4 ON-RAMP ALONG M4 INTO STANGER STREET, RIGHT ORDINANCE ROAD, INTO LEOPOLD STREET, RIGHT INTO WARWICK AVENUE, RIGHT ALICE STREET, RIGHT GREY STREET, LEFT INTO PRINCE ALFRED STREET TAXI RANK.

BETURN BOUTE

FROM PRINCE EDWARD STREET, LEFT INTO FIELD STREET, RIGHT INTO OLD FORT ROAD, LEFT INTO STANGER STREET INTO M4 AND PROCEED ALONG THE ALTERNATIVES SET OUT ABOVE IN REVERSE.

12.3 2206LS2206LS00054211 - WATERLOO TO VERULAM

(A). FROM AN APPROVED TAXI RANK IN CROCODILE ROAD, BAT ROAD, WOODPECKER ROAD, STIFANAT ROAD 20214, PYTHON ROAD, WOODPECKER ROAD TO M27 ALONG M27 TO THE TAXI RANK IN IRELAND STREET AND RETURN ALONG THE SAME ROUTE. (B). FROM APPROVED TAXI RANK IN MDENI ROAD, CROCODILE ROAD, TO ROAD 20250, ROAD 2026, LOVISA ROAD, 2028, CROCODILE ROAD, PLUM STREET 20108, ON M27 ALONG M27 TO THE TAXI RANK IN IRELAND STREET AND RETURN ALONG THE SAME ROUTE.

FIRST ALTERNATIVE

FROM ANY OF THE ROUTES AS SET OUT IN PARAGRAPHS (A) AND (B) ALONG M27, TO LOTUS ROAD, TEMPLE VALLEY, GARLAND STREET, MOSS STREET, INTO IRELAND STREET TAXI RANK AND RETURN ALONG THE SAME ROUTE.

SECOND ALTERNATIVE

IRELAND TAXI RANK PROCEED TO SOUTH RIDGE, WATERLOO MPA WAYBRIDGE, M27 TO WATERLOO.

12.4 2206LS2206LS00054212 - WATERLOO TO PHOENIX PLAZA

(A) FROM AN APPROVED TAXI RANK IN CROCODILE ROAD, BAT ROAD, WOODPECKER ROAD, STIFANAT ROAD 20214, PYTHON ROAD, WOODPECKER ROAD TO M27 TO M4 ON RAMP SOUTH TO R79 OTTAWA R102 TO PHOENIX HIGHWAY, PROCEED ALONG PHOENIX HIGHWAY TO PHOENIX PLAZA TAXI RANK AND RETURN ALONG THE SAME ROUTE.

(B) FROM APPROVED TAXI RANK IN MDENI ROAD, CROCODILE ROAD, TO ROAD 2026, LOVISA ROAD 20214, STIFANAT ROAD, ROAD 20114, LILLY ROAD 20113, LEMON ROAD 2028, CROCODILE ROAD, PLUM STREET ON M27 TO M4 ON RAMP SOUTH TO R79, OTTAWA R102 TO PHOENIX HIGHWAY, PROCEED ALONG PHOENIX P1929 TAXI RANK AND RETURN ALONG THE SAME ROUTE.



LGKZNG12-2019-JUN

REGION: ALL

Application Number: APP0112376 1)

Applicant: MP MLAMBO ID NO. 7301135660087

3)

Association: NONGOMA TAXI ASSOCIATION

Gazette Number: LGKZNG12-2019-JUN 2)

4) Applicant Address: O. BOX 185 NONGOMA KWAZULU-NATAL

Existing Licence Holder: NOT APPLICABLE 5)

ID NO. NOT APPLICABLE

Existing Licence Holder Address: 6)

NOT APPLICABLE

Type of application: NEW OPERATING LICENCE 7)

9) Vehicle Type: MINIBUS Region: ZULULAND 11)

Operating Licence Number: LGKZN0803000115 8)

10) 1 X 14 (SEATED) + 0 (STANDING)

22076I1205CN10151387 - NONGOMA TO VOSLOORUS. 12.1

> FROM NONGOMA TAXI RANK TURN LEFT AT JUNCTION ALONG ROAD R618 PROCEED STRAIGHT ALONG THE MAIN ROAD PASS NGOME BEFORE VRYHEID TURN LEFT INTO ROAD R69 AND CROSS OVER R34 REACHING T JUNCTION TAKE LEFT ALONG ROAD R33 TO DUNDEE AT BLOOD RIVER TURN RIGHT INTO ROAD R34 PROCEED STRAIGHT ALONG THE MAIN ROAD PASS UTRECHT (NO PICK UP OR DROP) AND PROCEED TO NEWCASTLE T JUNCTION TURN RIGHT ALONG N11 PROCEED STRAIGHT TO VOLKRUST AS OUR REFREHMENT POINT (NO PASSENGERS WILL BE PICKED UP) AND PROCEED TO ROBOTS TURN LEFT ALONG ROAD R32 TO HEIDELBURG PROCEED STRAIGHT TO BELFOUR (DROP CAN BE MADE AT BELFOUR, NO PICK UPS) ON PROCEEDING JUST BEFORE HEIDELBURG CROSS OVER N3 SUBWAY, DROP CAN BE MADE AT HEILDELBURG IF NO PASSENGERS TO BE DROPPED OFF, TURN RIGHT AND ENTER N3 HIGHWAY TO JOHANNESBURG. AT BOKSBURG VOLKRUST TURN LEFT ALONG BARRY MARIAN STREET AND CROSS OVER TO ROBOTS TO THE APPROVED TAXI RANK AND RETURN WITH A LOAD ALONG THE SAME ROUTE (NO PICK UPS TO BE MADE ON THE WAY BACK).

12.2 22076I21004R10050355 - NONGOMA TO DURBAN

> FROM AN APPROVED NONGOMA TAXI RANK, TURN RIGHT TO NONGOMA MAIN ROAD INTO R66, PROCEED ALONG R66 AND PASS ULUNDI AND MELMOTH (NO DROP OR PICK UP WILL BE MADE). PROCEED INTO R34 AND PASS NDUNDULU AND TURN RIGHT INTO R66 AND PASS ESHOWE. FROM ESHOWE TOWN TURN LEFT TO TOTAL GARAGE (WHICH IS REFRESHMENT AREA. NO DROP OR PICK UP WILL BE MADE). PROCEED ALONG R66 AND PASS GINGINDLOVU (NO DROP OR PICK UP WILL BE MADE), AND PROCEED TO DOKODWENI NZ ON-RAMP TURN RIGHT AND JOIN NZ TOLL ROAD, PASS THROUGH UMVOTI PLAZA AND PASS BALLITO AND TURN INTO RIGHT INTO M4 (DROP MAY BE MADE, NO PICKUPS), AND PROCEED ALONG M4 TO DURBAN INTO ORDINANCE ROAD, TURN LEFT INTO SOLDIERS WAY (DROP OFF AT THE KINGS GATE), TURN RIGHT INTO LEOPOLD ROAD REACHING WARWICK AVENUE, TURN RIGHT AND (DROP CAN BE MADE AT MARKET, NO PICK-UPS. PROCEED TO ALBERT ROAD AND TURN RIGHT TO UMNGENI ROAD, AND EXIT LEFT TO OSBORNE STREET AT THE APPROVED TAXI RANK. OFF LOAD, LOAD AND RETURN ALONG THE FORWARD ROUTE

ALTERANTIVE ROUTE
FROM APPROVED TAXI RANK IN NONGOMA FOLLOW ROUTE AS PER NO.1 ABOVE UP TO BALLITO, PROCEED ALONG N2 TOLL ROAD THROUGH
UMVOTI PLAZA AND EXIT TO R102 AT THE GATEWAY MALL TO UMNGENI ROAD, TURN LEFT AND DROP OFF AT THE DURBAN STATION, PROCEED TO
LEOPOLD ROAD AND DROP OFF AT KING'S GATE AND PROCEED ALONG AS DETAILED ABOVE.

FROM APPROVED TAXI RANK IN NONGOMA, PROCEED TO N2 TOLL ROAD, EXITING LEFT INTO N3. PROCEED ALONG N3, EXIT TO M13. DROP-OFF AT ENGEN GARAGE, CROSS OVER TO WARWICK AVENUE, INTO ALICE ROAD (DROP WILL BE MADE AT GREY STREET), PROCEED TO AN APPROVED RANK AT OSBORNE STREET AND RETURN ALONG ROUTE NUMBER 1 ABOVE.

12.3 2207612202BQ10050359 - NONGOMA TO NEWCASTLE

> FROM NONGOMA TAXI RANK, TURN LEFT INTO R618, PROCEED ALONG R618 TO NGOME (DROP ONLY), AND TURN LEFT INTO R69, AND CROSS OVER TO R33 ALONG VRYHEID. PROCEED ALONG R33 AND BLOOD RIVIER T-JUNCTION TURN RIGHT INTO R34 PROCEED ALONG R34 TO UTRECHT (DROP CAN BE MADE ONLY). PROCEED ALONG R34 AND PASS OSIZWENI AND MADADENI (NO DROP ONLY) AND PROCEED TO NEWCASTLE, INTO NEWCASTLE TAXI RANK. OFF LOAD, LOAD AND RETURN ALONG THE FORWARD ROUTE IN REVERSE

12.4 22076I2207J510050360 - NONGOMA TO VRYHEID

FROM NONGOMA TAXI RANK, TURN LEFT INTO R618, PROCEED ALONG R618 TO NGOME (DROP CAN BE MADE ONLY), PROCEED ALONG R618 AND TURN LEFT INTO R69, PROCEED ALONG TO VRYHEID TAXI RANK. OFFLOAD, LOAD AND RETURN ALONG FORWARD ROUTE IN REVERSE.

12.5 22076I22076I00050361 - NONGOMA TO PONGOLA

> FROM NONGOMA TAXI RANK, TURN RIGHT INTO R66, PROCEED ALONG R66 AND PASS MAHLANGASI (DROP CAN BE MADE), AND PROCEED TO MAGUDU ALONG R66, AT THE T JUNCTION TURN LEFT ALONG N2 ROAD, ENTERING TOWN, AND TURN RIGHT TO THE APPROVED TAXI RANK IN PONGOLA. OFF-LOAD, LOAD AND RETURN ALONG FORWARD ROUTE IN REVERSE.

12.6 22076I22077Z10050362 - NONGOMA TO MKHUZE

FROM NONGOMA TAXI RANK, TURN LEFT TO MAIN ROAD AND PROCEED TO THE JUNCTION AND TAKE RIGHT ALONG R618 AT SIPHAMBANWENI, TURN LEFT ALONG P234, AND PASS EKUTHOKOZENI (PICK-UPS IS MADE SUBJECT TO CONDITION 5 BELOW), PROCEED ALONG P234 TO N2 AND CROSS OVER TO N2 TO MKHUZE MAIN ROAD AND TURN LEFT TO APPROVED TAXI RANK AT MKHUZE. OFFLOAD AND LOAD RETURN ALONG THE FORWARD ROUTE IN REVERSE.

12.7 22076I2207XJ10050363 - NONGOMA TO EMPANGENI

FROM NONGOMA TAXI RANK TURN LEFT TO THE MAIN ROAD AT THE JUNCTION TURN RIGHT ALONG R618, AND PASS ALONG BUXEDEN AND HLABISA (NO PICK AND DROP MADE), PROCEED TO MATUBATUBA, AT THE N2 JUNCTION, TURN RIGHT INTO N2 AND PROCEED TO RICHARDS BAY (DROP IS MADE, NO PICK UPS). PROCEED ALONG R34 TO EMPANGENI AND DROP OFF ONLY PASSENGERS AT 'B' RANK AND PROCEED TO 'A' RANK. OFF-LOAD, LOAD AND RETURN ALONG THE FORWARD ROUTE IN REVERSE.

ALTERNATIVE ROUTE

FROM NONGOMA TAXI RANK, TURN RIGHT ALONG R66 AND PASS ULUNDI (NO PICK OR DROP) AND PROCEED TO MELMOTH ALONG R66 AND DROP WILL BE MADE ONLY. PROCEED ALONG R34 TO NDUNDULU (DROP ONLY), AND PROCEED ALONG R34 TO EMPANGENI. OFFLOAD AND LOAD AT EMPANGENI 'A' RANK AND RETURN ALONG THE FORWARD ROUTE IN REVERSE.



LGKZNG12-2019-JUN REGION: ALL

12.8 | 22076|11008Z10050364 - NONGOMA TO JOHANNESBURG

FROM NONGOMA APPROVED TAXI RANK, TURN LEFT AT JUNCTION, TURN RIGHT INTO R618, PROCEED ALONG R618 INTO R69. PROCEED ALONG R69 AND PASS VRYHEID AND CROSS OVER INTO R33; AT BLOOD RIVIER T JUNCTION TURN RIGHT INTO R34, AND PASS UTRECHT AND NEWCASTLE (NO PICK UP OR DROP WILL BE MADE). AT NEWCASTLE TURN RIGHT INTO N11. PROCEED ALONG N11 TO VOLKRUST (REFRESHMENT POINT) (NO PICK UP PICK), TURN LEFT INTO R23 AND PROCEED TO STANDERTON, HEIDELBERG AND BALFOUR (DROP CAN BE MADE, NO PICKS UPS), AND PROCEED INTO N3 SUBWAY AND TURN RIGHT INTO N3. PROCEED ALONG N3 TO JOHANNESBURG, AND PASS BOKSBURG, VOSLOORUS (NO PICK OR DROP) AND TURN LEFT INTO M2. PROCEED ALONG M2 AND TURN LEFT INTO M2. PROCEED ALONG M2 AND TURN LEFT INTO RISSIK STREET, INTO WOLMARANS STREET, TURN RIGHT INTO WANDERERS STREET AND TURN LEFT INTO AN APPROVED TAXI RANK. OFFLOAD AND LOAD AND RETURN ALONG THE FORWARD ROUTE IN REVERSE.



LGKZNG12-2019-JUN

REGION: ALL

I)	Application	Number:	APP01	12386
----	-------------	---------	-------	-------

Applicant: SZ MTHIYANE ID NO. 9409035461080 Association: NOT AVAILABLE 3)

2) 4)

Applicant Address: LOT 904 MTHOMBOTHI STREET KWAMSANE TOWNSHIP MTUBATUBA

Gazette Number: LGKZNG12-2019-JUN

Existing Licence Holder: NOT APPLICABLE **ID NO.** NOT APPLICABLE 5)

Existing Licence Holder Address: NOT APPLICABLE 6)

Type of application: NEW OPERATING LICENCE

Vehicle Type: MOTORCAR 9) Region: UMKHANYAKUDE 11)

Operating Licence Number: NOTAVAILABLE 8)

1 X 4 (SEATED) + 0 (STANDING) 10)

KZPRERC2787818 - CHARTER SERVICE: FROM BOXER STORE IN MTUBATUBA TO VARIOUS DESTINATION POINTS WITHIN A FIFTY (50KM) KILOMETERS RADIUS AND RETURN.



LGKZNG12-2019-JUN

REGION: ALL

Applicant ET PHENY AND CONTROL OF THE PROVINCE OF KWAZULU ANTAL AND RETURN PRODUCTION OF A STREET, NON DRIVE DIAZA TAX BANK INTO STREET OR CONTROL STREET, JOHN RIGHT INTO INTO BANK PROVINCE OF KWAZULU ANTAL AND RETURN PRODUCTION OF A STREET, NON DRIVE DIAZA TAX BANK INTO STREET OR CONTROL STREET, JOHN RIGHT INTO INTO BANK INTO STREET OR CONTROL STREET, JOHN RIGHT INTO INTO BANK INTO STREET OR WARDEN STREET, JOHN RIGHT INTO BANK INTO STREET OR WARDEN STREET, JOHN RIGHT INTO BANK INTO BANK INTO STREET OR WARDEN STREET, JOHN RIGHT INTO BANK INTO BANK INTO STREET OR WARD STREET, JOHN RIGHT INTO BANK INTO BANK INTO STREET OR WARD STREET, JOHN RIGHT INTO BANK INTO	1)	Application Number: APP0112392	2)	Gazette Number: LGKZNG12-2019-JUN
DI NO. 491300231067 Association: WTH/EID TAXI ASSOCIATION POPMENT WTH/EID PAZA TAXI PANK TO DESCRIPTOR TO DESCRIPTOR THE POPMENT WTH/EID TAXI ASSOCIATION POPMENT WTH/EID PAZA TAXI PANK TO DESCRIPTOR TO DESCRIPTOR THE POPMENT WTH/EID PAZA TAXI PANK TO DESCRIPTOR TH	'		•	
Evisiting Licence Holder: NB PHENYANE Second Second	3)	ID NO. 4811300231087	4)	PO. BOX 221
ID NO. 4198305279080 P O SPORT STATE OF THE SAME TO STATE OF THE SAME T		7,000,000		
The Proposition of the Control of th	5)		6)	P O BOX 221
73 Type of application: DECEASED TRANSFER 8, 9 Operating Licence Number: LOKZN0803000398 Vehicle Type: MINIBUS 10 1 X 15 (SEATED) + 0 (STANDING)				
99 Vehicle Type: MINIBUS 10) 1 X 15 (SEATED) + 0 (STANDING) 110 Region: ZULULAND 111 Region: ZULULAND 112 2100M2506(10047701 - VPIYHEID PLAZA TAXI RANK TO MSAHWENI TAXI RANK 12 2100M2506(10047701 - VPIYHEID PLAZA TAXI RANK TO MSAHWENI TAXI RANK POM VPIYHEID PLAZA TAXI RANK IN VPIYHEID INTO STRETCH GRESCRINT ROAD, TUNN 12-2 2100M2100M10007987 - VPIYHEID PLAZA TAXI RANK TO MSAHWENI STORE TAXI 12-2 2100M2100M10007987 - VPIYHEID PLAZA TO SKOLBERG 12-2 2100M2100M10007987 - VPIYHEID PLAZA TO SKOLBERG 12-2 2100M2100M10007987 - VPIYHEID PLAZA TO SKOLBERG 12-3 200P62200F80007989 - OPHATER SEPTIVCE 12-4 200P6220F80007989 - OPHATER SEPTIVCE 12-5 200P6220F8000798 - OPHATER SEPTICE 12-5 200P6220F8000799 - OPHATER SEPTICE 12-5 200P6220F800				
11) Region: ZULULAND 12.1 ZIOMIZOSOKGIO047701 - VRYHEID PLAZA TAXI RANK TO MSAHWENI TAXI RANK RROM VRYHEID PLAZA TAXI RANK TO MSAHWENI TAXI RANK RROM VRYHEID PLAZA TAXI RANK IN VRYHEID INTO STRETCH CRESCENT ROAD, TURN LET HITO ROA, CONTINUE AND TURN RIGHT INTO PEZA CONTINUE AND PASS MMYATHI POST OFFICE AND CONTINUE TO MSAHWENI STORE TAXI RANK AND RETURN. 12.2 ZIOMIZIOMICOOTYSS - VRYHEID PLAZA TO SKOLBERG RROM VRYHEID PLAZA TAXI RANK INTO CHURCH STREET, TURN RIGHT INTO EMMET STREET, JOIN RISS, CONTINUE WITH THE SAME ROAD AND TURN LET HITO SKOLBERG TAXI RANK AND RETURN. 12.3 ZORGEOGROGOOFYSS - CHAIFER SERVICE RROM VRYHEID TAXI RANK TO POINTS WITHIN THE PROVINCE OF KWAZULU-NATAL AND RETURN. 12.4 ZIOMITIODOFTIODATORZE - VRYHEID TO WANDERRERS & WOLLMANANS (WANDERRERS & WOLLMANANS) RROM RAILWAY STATION, TURN RIGHT INTO STREETCH CRESCENT, TO CHURCH STREET, INTO RISA AND TURN RIGHT INTO INTI INTO LIANGSNEK STREET, LET HITO JOUBENT STREET, THEN RIGHT AND AND HIT PERMANT STREET IN VOLKINGTH, THEN CONTINUE WITH 182 PAST STRAIDERTON, STREET, KIPT ON DE VILLERS, INTO WANDERRESS STREET, THAN RIGHT AND	7)	**	8)	
12.1 2100M12208KG10947701 - VRYHEID PLAZA TAXI RANK TO MSAHWENI TAXI RANK FROM VRYHEID PLAZA TAXI RANK IN DASHAWENI TAXI RANK ROM VRANEID PLAZA TAXI RANK IN VRYHEID PLAZA TAXI RANK IN ON MSAHWENI TAXI RANK ROM VRYHEID PLAZA TAXI RANK IN VRYHEID PLAZA TAXI RANK IN DASHAWENI STORE TAXI RANK ROM RETURN. 12.2 2100M1200M10007997 - VRYHEID PLAZA TO SKOLBERG ROM VRYHEID PLAZA TAXI RANK INTO CHURCH STREET, TURN RIGHT INTO EMMET STREET, JOIN R33, CONTINUE WITH THE SAME ROAD AND TURN LEFT INTO SKOLBERG TAXI RANK ROM DETURN. 12.3 220R9822096930007992 - CHARTER SERVICE PROM VRYHEID TAXI RANK AND RETURN ROM PROMISED THE PROM VRYHEID TAXI RANK TO POINTS WITHIN THE PROVINCE OF KWAZULU-NATAL AND RETURN. 12.4 2100M1200F10007992 - CHARTER SERVICE PROM VRYHEID TAXI RANK TO POINTS WITHIN THE PROVINCE OF KWAZULU-NATAL AND RETURN. 12.4 220M11000F110007992 - VRYHEID TO WANDERERS & WOLMARANS (WANDERERS & WOLMARANS) PROM RAILWAY STATION, TURN RIGHT INTO STREETCH ORESCENT, TO CHURCH STREET, INTO R84 AND TURN RIGHT INTO INTI INTO LAINSSNEK STREET, LEFT INTO JOURNATH TO RIGHT ROM TO AND AND THE PROM TO AND AND THE PROMISE THE PROMISE AND THE PROMISE THE PROMISE AND THE P	9)	••	10)	1 X 15 (SEATED) + 0 (STANDING)
FROM INTYREED PLAZA TAXII RAINE TO INSAHWENI TAXI RAINE ROM VIRYHEID PLAZA TAXI RAINE IN VIRYHEID INTO STRETCH CRESCENT ROAD, TURN REST WITH THE SAME ROAD RETURN AND TURN RIGHT INTO PEZA, CONTINUE AND PASS IMMATHI POST OFFICE AND CONTINUE TO MGAHWENI STORE TAXI RAINE AND RETURN AND RET	11)	Region: ZULULAND		
LEFT INTO R88, CONTINUE AND TURN RIGHT INTO P274, CONTINUE AND PASS MNYATH POST OFFICE AND CONTINUE TO MSAHWENI STORE TAXI, RANK AND RETURN. 12.2 (200M)12:00M1000/9897 - VRYHEID PLAZA TO SKOLBERG ROM VEYWEID PLAZA TAXI RANK AND RETURN. 12.3 (200R)12:00M1000/9897 - VRYHEID PLAZA TO SKOLBERG RFOM VEYWEID TAXI RANK AND RETURN. 12.4 (200R)12:00M1000/9897 - VRYHEID TO HANDERERS & WOLMARANS (WANDERERS & WOLMARANS) RFOW METHER TO SKOLBERG TAXI RANK AND RETURN. 12.4 (200M)10:00F100/7892 - VRYHEID TO WANDERERS & WOLMARANS (WANDERERS & WOLMARANS) RFOW METHER TO JOURGET STREET, THEN RIGHT AGAIN INTO PIRCAMS STREET, IN TO P34 AND TURN RIGHT INTO N1 INTO LAINSSNEK STREET, LEFT INTO JOURGET STREET, THEN RIGHT AGAIN INTO PIRCAMS STREET, IN TO JOURGET STREET, THEN RIGHT AGAIN INTO PIRCAMS STREET, IN TO JOURGET STREET, THEN RIGHT AGAIN INTO PIRCAMS STREET, INTO JOURGET STREET, THEN RIGHT AGAIN INTO PIRCAMS STREET, IN TO JOURGET STREET, THEN RIGHT AGAIN INTO PIRCAMS STREET, INTO JOURGET STREET, THEN RIGHT AGAIN INTO PIRCAMS STREET, INTO JOURGET STREET, THEN RIGHT AGAIN INTO PIRCAMS STREET, THEN RIGHT INTO PIRCAMS THE AGAIN STREET, THEN RIGHT AGAIN INTO PIRCAMS STREET, THEN RIGHT AGAIN INTO PIRCAMS STREET, THEN RIGHT INTO PIRCAMS THE AGAIN STREET, THEN RIGHT INTO PIRCAMS THE AGAIN STREET, THEN RIGHT INTO PIRCAMS THE AGAIN STREET, THEN RIGHT INTO RIGH	12.1	2100M12206KG10047701 - VRYHEID PLAZA TAXI RANK TO MSAHWENI TAXI	RANK	
FROM VRYVEID PLAZA TAXI RANK INTO CHURCH STREET, TURN RIGHT INTO EMMET STREET, JOIN RSS, CONTINUE WITH THE SAME ROAD AND TURN 12.3 200962209800047992 - CHARTER SERVICE, CHARTE		LEFT INTO R69, CONTINUE AND TURN RIGHT INTO P274, CONTINUE AND P		
LEFT INTO SKOLBERG TAXI RANK AND RETURN. 12.4 2009/13/2009/10/03/2009-CHARTER SERVICE FROM VRYHEID TAXI RANK TO POINTS WITHIN THE PROVINCE OF KWAZULU-NATAL AND RETURN. 12.4 2100M1100/F100/7692-VRYHEID TO WANDERERS & WOLMARANS (WANDERERS & WOLMARANS) FROM RANLWY STATION, TURN RIGHT INTO STRETCH ORSESORT, TO AURICH STREET, IN OUR RUIST. THEN CONTINUE WITH R39 PAST STANDERTON, PASSING GREYLINGSTAD THEN RIGHT INTO STRETCH ORSESORT, TO AURICH STREET, IN OUR BUSY AND THEN RIGHT INTO MY DESTREMENT OR PASSING BUSY AND STANDERTON, PASSING GREYLINGSTAD THEN RIGHT INTO MY DESTREMENT. PAS IN GREYLINGSTAD THEN RIGHT INTO MY DESTREMENT OR WEST, TURN INTO RISSIK STREET, INTO DE VILLIERS, INTO WANDERERS STREET, TAXI RANK IN JOHANNESBURG, AND RETURN USING THE SAME ROUTE 12.5 2070/S210/FK100/7693 - VRYHEID PLAZA TAXI RANK INTO STRETCH CRESCENT ROAD. TURN LEFT INTO R68, CONTINUE WITH THE SAME ROAD, TURN RIGHT INTO R69, PROCEED ALONG R68 INTO NONGOMA TAXI RANK AND RETURN USING THE SAME ROAD. TURN RIGHT INTO R69, PROCEED ALONG R68 INTO NONGOMA TAXI RANK AND RETURN USING THE SAME ROAD. TURN RIGHT INTO MAHLABATHINI THEN PROCEED TO MASHONA TAXI RANK AND RETURN USING THE SAME ROUTE 12.7 2100M1220/GYV10047695 - VRYHEID PLAZA TAXI RANK TO MAHLABATHINI THEN PROCEED TO MASHONA TAXI RANK AND RETURN USING THE SAME ROUTE 12.7 210M1220/GS010047695 - VRYHEID PLAZA TAXI RANK TO MAHLABATHINI THEN PROCEED TO MASHONA TAXI RANK AND RETURN USING THE SAME ROUTE 12.7 210M1220/GS010047695 - VRYHEID PLAZA TAXI RANK TO MURBANCH THE SAME ROAD TURN RIGHT INTO GRAY AND CONTINUE WITH THE SAME ROAD RAND RIGHT INTO EMPANGENI TAXI RANK AND RETURN USING THE SAME ROAD TURN RIGHT INTO MAHLABATHINI THEN PROCEED TO MASHONA TAXI RANK AND RETURN USING THE SAME ROAD TURN RIGHT INTO GRAY AND CONTINUE WITH THE SAME ROAD AND TURN RIGHT INTO GRAY STREET, THO GRAY AND CONTINUE WITH THE SAME ROAD AND TURN RIGHT INTO GRAY AND CONTINUE WITH THE SAME ROAD AND TURN RIGHT INTO GRAY STREET, THO ROAD THEN TURN LEFT INTO GRAY FROM THE RIGHT RANK RAND RETURN. 12.1 2100M1220JS10	12.2	2100M12100M100047987 - VRYHEID PLAZA TO SKOLBERG		
FROM YRYHEID TAXI RANK TO POINTS WITHIN THE PROVINCE OF KWAZULU-NATAL AND RETURN. 12.4 2100M1100FT100F7892 - VRYHEID TO WANDERERS & WOLMARANS (WANDERERS & WOLMARANS) FROM RANLWY STATION. TURN RIGHT INTO STRETCH ORSCENT, TO CHURCH OT STREET, THO RIGH AND TURN RIGHT INTO MILI INTO LAINGSWEK STREET, LIST INTO JOUBERT STREET, THEN RIGHT AGAIN INTO PIENABS STREET, IN OUR RUIST, THEN CONTINUE WITH R93 PAST STANDERTON, PASSING GREYLINGSTAD THEN RIGHT INTO AWDERERS STREET, TAXI FANKIN JOHANNESBURG, AND RETURN USING THE SAME ROUTE 12.5 2070JE200FK10047893 - VRYHEID PLAZA TAXI RANK IN ON HONOOMA FROM YRYHEID PLAZA TAXI RANK INTO STRETCH CRESCENT ROAD, TURN LEFT INTO R86, CONTINUE WITH THE SAME ROAD, TURN RIGHT INTO R96, PROCEED ALONG R86 INTO KONGOMA TAXI RANK AND RETURN USING THE SAME ROAD, TURN RIGHT INTO MILI RIGHT INTO MAILBATHIN THEN PROCEED TO MASHONATHIN SAME ROUTE 12.6 2100M1220GYW10047695 - VRYHEID PLAZA TAXI RANK TO MAHLBATHIN THEN RIGHT INTO R86, PROCEED ALONG R86 INTO KONGOMA TAXI RANK AND RETURN USING THE SAME ROAD. TURN LEFT INTO R86 AND CONTINUE WITH R86, THEN TURN RIGHT INTO MAHLBATHINI THEN PROCEED TO MASHONATAXI RANK AND RETURN USING THE SAME ROUTE 12.7 2100M1220GYU10047697 - VRYHEID PLAZA TAXI RANK TO MAHLBATHINI THEN PROCEED TO MASHONATAXI RANK AND RETURN USING THE SAME ROUTE 12.8 2100M1220GS10047697 - VRYHEID PLAZA TAXI RANK TO BERPANGENI RETURN USING THE SAME ROUTE 12.9 2100M1220GS10047697 - VRYHEID PLAZA TAXI RANK TO BERPANGENI RETURN USING THE SAME ROUTE 12.9 2100M1220GS10047697 - VRYHEID PLAZA TAXI RANK TO BURBAN FROM WRYHEID PLAZA TAXI RANK (IN VRYHEID AND STREETCH CRESCENT, TURN LEFT INTO EAST STREET INTO R84 AND CONTINUE WITH THE SAME ROAD AND TURN RIGHT INTO MARKAND RETURN. RETURN JOURNEY. SAME AS FORWARD JOURNEY. 12.9 2100M1220GS10047697 - VRYHEID PLAZA TAXI RANK AD DURBAN FROM WRYHEID PLAZA TAXI RANK INTO STRETCH CRESCENT ROAD, TURN LEFT INTO R89, TURN LEFT INTO DA4A, CONTINUE WITH THE SAME ROAD AND TURN RIGHT INTO PAUL PIETTERSBURG TAXI RANK AND RETURN. RETURN JOURNEY. SAME A			ГО ЕММЕ	T STREET, JOIN R33, CONTINUE WITH THE SAME ROAD AND TURN
12.4 2100M11000FT10047692 - VRYHEID TO WANDERERS & WOLMARANS (WANDERERS & WOLMARANS) FROM RAILWAY STATION, TURN RIGHT INTO ERSCENT, TO CHURCH STREET, INTO R94 AND TURN RIGHT INTO N11 INTO LAINGSNEK STREET, LET INTO DUBERT STREET, THEN RIGHT AGAIN INTO PIENARS STREET, IN VOLKBUST, THEN CONTINUE WITH R23 PAST STANDERTON, PASSING GREYLINGSTAD THEN RIGHT TO R51 PASSING BARE (THEN THEN RIGHT AGAIN INTO PIENARS STREET, IN VOLKBUST, THEN CONTINUE WITH R23 PAST STANDERTON, PASSING GREYLINGSTAD THEN RIGHT TO R51 PASSING BARE (THEN THEN RIGHT AGAIN ROUND TO JOIN NS PASSING HEIDELBERG TURN LEFT TO WE WEST, TURN INTO RISSK STREET, INTO DEVALUE AND RETURN LINGSTON WE WEST, TURN INTO RISSK STREET, INTO DEVALUE AND RETURN LINGSTON WE WEST, TURN INTO RISSK STREET, INTO DEVALUE AND RETURN LINGSTON HE ASAME ROOD. 2027/JS2/GOPK10047893 - VERYHEID PLAZA TAXI RANK TO NONGOMA FROM WYHEID PLAZA TAXI RANK INTO STREET CHESCENT ROAD, TURN LEFT INTO R86, CONTINUE WITH THE SAME ROAD. TURN LEFT INTO R87 AND RETURN USING THE SAME ROAD TURN LEFT INTO R87 AND RETURN USING THE SAME ROAD. 12.6 2100M1220GW10047895 - VRYHEID PLAZA TAXI RANK TO MAHLABATHINI FROM PLAZA TAXI RANK INTO CHURCH STREET, INTO R94 CONTINUE WITH THE SAME ROAD TURN LEFT INTO R86 AND CONTINUE WITH R86, THEN TURN WEIGH THE SAME ROAD TURN LEFT INTO R87 AND CONTINUE WITH R86, THEN TURN RIGHT INTO R87 AND CONTINUE WITH R86, THEN TURN RIGHT INTO R87 AND CONTINUE WITH THE SAME ROAD RASS MELMOTH TURN LEFT TO RWALMIN, CONTINUE THE SAME ROAD AND TURN RIGHT INTO EMPANGENIT TO R94 AND CONTINUE WITH THE SAME ROAD AND TURN RIGHT INTO EMPANGENIT TO R94 AND CONTINUE ALONG R94, PASS MELMOTH JOINING R86, PASS ESHOWE, PASS GRINDHOUV III, JOIN NP PROCEDED ALONG R9. PASS GRINDHOUV THE JOIN RY PASS DALLTO THEN CONTINUE ALONG R94, PASS LOUWSBURG, CONTINUE ALONG R96, PASS LOUWSBURG, CONTINUE ALONG R96, PASS LOUWSBURG, CONTINUE ALONG R96, PASS LOUWSBURG, CONTINUE ALONG R99, PASS LOUWSBURG, CONTINUE ALONG R99, PASS LOUWSBURG, CONTINUE ALONG R99, PASS LOUWSBURG, CONTINUE WITH THE SAME ROAD AND TURN	12.3	2209R32209R300047992 - CHARTER SERVICE		
FROM RAILWAY STATION, TURN RIGHT INTO STRETCH CRESCENT, TO CHURCH STREET, INTO R34 AND TURN RIGHT INTO N11 INTO LAINGSNEK STREET, LEFT INTO JOUBERT STREET, THEN RIGHT AGAIN INTO PENAAR STREET, IN VOLKRUST, THEN CONTINUE WITH R29 PAST STANDERTON, PASSING GREYLINGSTO, WHYEID PLAZA TAXI RANK TO BE FOR SAFE ON AN PASSING HEIDELEBERGT TURN TURN INTO RISSIK STREET, IAM STREET, IAM SAFE ON AN PASSING HEIDELEBERGT TURN USING THE DAW STREET, IAM STREET, IAM SAFE ON AN PASSING HEIDELEBERGT TURN USING THE DAW READ THAN 10 AND RETURN USING THE DAW READ THAN IN JOURNEY SAFE ON AN PASSING AND RETURN USING THE DAW ROLL OF THE SAME ROUTE. 12.6 2100M 1200F POLICE STATION THEN TURN RIGHT INTO R06, PROCEED ALONG R06 INTO NONGOMA TAXI RANK AND RETURN USING THE SAME ROUTE. 12.6 2100M 1200F WINDOW 100 FASS AND THE TURN RIGHT INTO R06, PROCEED ALONG R06 INTO NONGOMA TAXI RANK AND RETURN USING THE SAME ROUTE. 12.6 2100M 1200F WINDOW 100 FASS AND THE SAME ROAD TURN LEFT INTO R06 AND CONTINUE WITH R06, THEN TURN RIGHT INTO MAHLABATHIN THEN PROCEED TO MASHONA TAXI RANK AND RETURN USING THE SAME ROUTE. 12.7 2100M 1200F WINDOW 100 FASSING THE SAME ROAD TURN LEFT INTO R06 AND CONTINUE WITH R06, THEN TURN RIGHT INTO MAHLABATHIN THEN PROCEED TO MASHONA TAXI RANK AND RETURN USING THE SAME ROUTE. 12.8 2100M 1200F WINDOW 100 FASSING THE SAME ROAD AND TURN RIGHT INTO EAST STREET INTO R06 AND CONTINUE WITH THE SAME ROAD AND TURN RIGHT INTO BASE AND CONTINUE WITH THE SAME ROAD AND TURN RIGHT INTO BASE AS CONVARION JOURNEY. 12.8 2100M 1200F SAME AS CONVARION JOURNEY. 12.9 1200M 1200F SAME AS CONVARION JOURNEY. 12.10 1200M 1200F SAME AS CONVARION JOURNEY. 12.11 2100M 1200F SAME AS CONVARION JOURNEY. 12.12 1200M 1200F SAME AS CONVAR		FROM VRYHEID TAXI RANK TO POINTS WITHIN THE PROVINCE OF KWAZUL	U-NATAI	AND RETURN.
STREET, LEFT INTO JOUBERT STREET, THEN RIGHT AGAIN INTO PIENAAR STREET, IN YOLKRUST, THEN CONTINUE WITH R28 PAST STANDERTON, PASSING GREVLINGSTAD THEN RIGHT TO RS! PASSING BALFOUR TO JOIN NS PASSING REDELEBERG TURN LEFT TO AVE WEST, TURN INTO RISSIK STREET, INTO DE VILLIERS, INTO WANDERERS STREET, TAXI RANK IN JOHANNESBURG, AND RETURN USING THE SAME ROUTE 12.5 2070/SECOPET PLAZA TAXI RANK INTO STRETCH CRESCENT ROAD. TURN LEFT INTO R86, CONTINUE WITH THE SAME ROAD. TURN RIGHT INTO R86, PROSEDED PLAZA TAXI RANK INTO STRETCH CRESCENT ROAD. TURN LEFT INTO R86, CONTINUE WITH THE SAME ROAD. TURN RIGHT INTO R86, PROCEED ALONG R86 INTO NONGOMA TAXI RANK AND RETURN USING THE SAME ROUTE. 12.6 2100M12206YW10047695 - VRYHEID PLAZA TAXI RANK TO MAHLABATHIN! FROM PLAZA TAXI RANK INTO CHURCH STREET, INTO R84 CONTINUE WITH THE SAME ROAD TURN LEFT INTO R86 AND CONTINUE WITH R86, THEN TURN RIGHT INTO MAHLABATHINI THEN PROCEED TO MASHONA TAXI RANK AND RETURN USING THE SAME ROUTE 12.7 2100M121005B10047696 - VRYHEID PLAZA TAXI RANK TO EMPANGEN! FROM VRYHEID PLAZA TAXI RANK INT VRYHEID INTO STRETCH CRESCENT, TURN LEFT INTO EAST STREET INTO R84 AND CONTINUE WITH THE SAME ROAD, PASS MELMOTH TURN LEFT TO NEWALINI. CONTINUE THE SAME ROAD AND TURN RIGHT INTO EMPANGEN! TAXI RANK AND RETURN. 12.8 2100M12206LS10047697 - VRYHEID PLAZA TAXI RANK TO DURBAN FROM VRYHEID PLAZA TAXI RANK LEFT INTO EAST STREET INTO BAY AND CONTINUE ALONG R84, PASS MELMOTH JOINING R86, PASS ESHOWS. FROM VRYHEID PLAZA TAXI RANK LEFT INTO EAST STREET INTO TO R84 AND CONTINUE ALONG THE COAST THEN TURN LEFT INTO LEFT BAY AND RETURN. 12.9 2100M12206LS10047697 - VRYHEID PLAZA TAXI RANK TO DURBAN FROM VRYHEID PLAZA TAXI RANK INTO STREETCH CRESCENT, TURN LEFT INTO NEW MARKET TURN INTO OLD FOR ROBAT HEN TURN LEFT INTO LEFT BAY AND RETURN. 12.10 2100M122100HS10047699 - VRYHEID PLAZA TAXI RANK TO DURBAN STRICON TAXI RANK, AND RETURN. RETURN JOURNEY: SAME AS FORWARD JOURNEY. 12.11 2100M12100HS10047699 - VRYHEID PLAZA TO PAULPIETTERSBURG. FROM VRYHEID PLAZA TAXI R	12.4	2100M11000FT10047692 - VRYHEID TO WANDERERS & WOLMARANS (WAND	ERERS	& WOLMARANS)
FROM VRYHEID PLAZA TAXI RANK INTO STRETCH CRESCENT ROAD, TURN LEFT INTO R66, CONTINUE WITH THE SAME ROAD, TURN RIGHT INTO R618, PASS NGOME POLICE STATION THEN TURN RIGHT INTO R66, PROCEED ALONG R66 INTO NONGOMA TAXI RANK AND RETURN USING THE SAME ROAD TURN LEFT INTO R65 AND CONTINUE WITH SAME ROAD TURN LEFT INTO R66 AND CONTINUE WITH R66, THEN TURN RIGHT INTO MAHLABATHINI THEN PROCEED TO MASHONA TAXI RANK AND RETURN USING THE SAME ROAD TURN LEFT INTO R66 AND CONTINUE WITH R66, THEN TURN RIGHT INTO MAHLABATHINI THEN PROCEED TO MASHONA TAXI RANK AND RETURN USING THE SAME ROUTE 12.7 2100M12100S610047666 - VRYHEID PLAZA TAXI RANK TO EMPANGEN FROM VRYHEID PLAZA TAXI RANK IN VRYHEID NIVE STRETCH CRESCENT, TURN LEFT INTO R34 STREET INTO R34 AND CONTINUE WITH THE SAME ROAD, PASS MELMOTH TURN LEFT TO NKWALINI, CONTINUE THE SAME ROAD AND TURN RIGHT INTO EMPANGENI TAXI RANK AND RETURN. 12.8 2100M1220B1510047667 - VRYHEID PLAZA TAXI RANK TO DURBAN FROM VRYHEID PLAZA TAXI RANK IN VRYHEID PLAZA TAXI RANK TO DURBAN FROM VRYHEID PLAZA TAXI RANK LEFT INTO CAST STREET INTO R34 AND CONTINUE ALONG R24, PASS MELMOTH JOINING R66, PASS ESHOWE, PASS GRIGNIDLOVU TILL, JOIN NO PROCEED ALONG NO. PASS ASSISTED THE COAST THEN TURN LEFT INTO UMGEN ROAD AND TURN RIGHT INTO LEOPARD STREET THEN JOIN BEFREA ROAD, CONTINUE INTO NEW MARKET TURN INTO OLD FORT ROAD THEN TURN LEFT INTO MIGHT INTO LEOPARD STREET THEN JOIN BEFREA ROAD, CONTINUE INTO NEW MARKET TURN INTO OLD FORT ROAD THEN TURN LEFT INTO MIGHT INTO LEOPARD STREET THEN JOIN BEFREA ROAD, CONTINUE ALONG R69, PASS LOUWSBURG, CONTINUE ALONG R69 THEN TURN LEFT INTO NEXALD PLAZA TO POLICATE OF THE SAME ROAD AND TURN RIGHT INTO AND PROCEED LOTTIL REACHING PONGOLA TAXI RANK, AND RETURN. FROM VRYHEID PLAZA TAXI RANK INTO STRETCH CRESCENT ROAD, TURN LEFT INTO R69, CONTINUE ALONG R69, PASS LOUWSBURG, CONTINUE WITH THE SAME ROAD AND TURN RIGHT INTO PAULPIETTERSBURG TAXI RANK AND RETURN. FROM VRYHEID PLAZA TAXI RANK INTO STRETCH CRESCENT ROAD, TURN LEFT INTO R69, TURN LEFT INTO PA44, CONTINUE WI		STREET, LEFT INTO JOUBERT STREET, THEN RIGHT AGAIN INTO PIENAAR PASSING GREYLINGSTAD THEN RIGHT TO R51 PASSING BALFOUR TO JOIN	STREET, I N3 PAS	IN VOLKRUST, THEN CONTINUE WITH R23 PAST STANDERTON, SING HEIDELBERG TURN LEFT TO M2 WEST, TURN INTO RISSIK
R618, PASS RIGOME POLICE STATION THEN TURN RIGHT INTO R86, PROCEED ALONG R86 INTO NONGOMA TAXI RANK AND RETURN USING THE SAME ROUTE 12.6 2100M12206YW10047695 - VRYHEID PLAZA TAXI RANK TO MAHLABATHINI FROM PLAZA TAXI RANK INTO CHURCH STREET, INTO R34 CONTINUE WITH THE SAME ROAD TURN LEFT INTO R86 AND CONTINUE WITH R86, THEN TURN RIGHT INTO MAHLABATHINI THEN PROCEED TO MASHONA TAXI RANK AND RETURN USING THE SAME ROUTE 12.7 2100M121005B10047696 - VRYHEID PLAZA TAXI RANK TO EMPANGENI FROM VRYHEID PLAZA TAXI RANK IN RYTHEID INTO STRETCH CRESCENT, TURN LEFT INTO EAST STREET INTO R34 AND CONTINUE WITH THE SAME ROAD PASS MELMOTH TURN LEFT TO NKWALINI, CONTINUE THE SAME ROAD AND TURN RIGHT INTO EMPANGENI TAXI RANK AND RETURN. RETURN JOURNEY: SAME AS FORWARD JOURNEY. 12.8 2100M12206LS10047697 - VRYHEID PLAZA TAXI RANK TO DURBAN FROM VRYHEID PLAZA TAXI RANK LEFT INTO EAST STREET INTO R34 AND CONTINUE ALONG R34, PASS MELMOTH JOINING R86, PASS ESHOWE, PASS GINSINDLOVU TILL JOIN N2 PROCEED ALONG N2, PASS BALLITO THEN CONTINUE ALONG R34, PASS MELMOTH JOINING R86, PASS ESHOWE, PASS GINSINDLOVU TILL JOIN N2 PROCEED ALONG N2, PASS BALLITO THEN CONTINUE ALONG THE COAST THEN TURN LEFT INTO UMGENI ROAD AND TURN RIGHT INTO LEOPARD STREET THEN JOIN BEREA ROAD, CONTINUE TIND NEW MARKET TURN INTO OLD FORT ROAD THEN TURN LEFT INTO UMGENI ROAD THEN TURN LEFT INTO WAS MARKET TURN JOURNEY. SAME AS FORWARD JOURNEY. 12.9 2100M12100HB10047698 - VRYHEID PLAZA TO PONGOLA RETURN JOURNEY: SAME AS FORWARD. 12.10 2100M1220J310047699 - VRYHEID PLAZA TO PONGOLA RETURN JOURNEY: SAME AS FORWARD. 12.11 2100M1220J310047699 - VRYHEID PLAZA TO PAULPIETTERSBURG. FROM VRYHEID PLAZA TAXI RANK INTO CHURCH STREET, TURN RIGHT INTO R69, TURN LEFT INTO P34/4, CONTINUE WITH THE SAME ROAD AND TURN RIGHT INTO PAULPIETTERSBURG TAXI RANK. RETURN. FROM VRYHEID PLAZA TAXI RANK, TO STREET CH CRESCENT ROAD, TURN LEFT INTO R69, TURN LEFT INTO P34/4, CONTINUE WITH THE SAME ROAD AND TURN RIGHT INTO PAULPIETTERSBURG TAXI RANK AND RETURN. RETURN JOURNEY: SAME AS FO	12.5	2207J52100FK10047693 - VRYHEID PLAZA TAXI RANK TO NONGOMA		·
FROM PLAZA TAXI RANK INTO CHURCH STREET, INTO R34 CONTINUE WITH THE SAME ROAD TURN LEFT INTO R66 AND CONTINUE WITH R66, THEN TURN RIGHT INTO MAHLABATHINI THEN PROCEED TO MASHONA TAXI RANK AND RETURN USING THE SAME ROUTE 12.7 2100M12100SB10047696 - VRYHEID PLAZA TAXI RANK TO EMPANGENI FROM VRYHEID PLAZA TAXI RANK IN VPYHEID INTO STRETCH CRESCENT, TURN LEFT INTO EAST STREET INTO R34 AND CONTINUE WITH THE SAME ROAD, PASS MELMOTH TURN LEFT TO NIXWALINI, CONTINUE THE SAME ROAD AND TURN RIGHT INTO EMPANGENI TAXI RANK AND RETURN. RETURN JOURNEY: SAME AS FORWARD JOURNEY. 12.8 2100M1220GLS10047697 - VRYHEID PLAZA TAXI RANK TO DURBAN FROM VRYHEID PLAZA TAXI RANK LEFT INTO EAST STREET INTO R34 AND CONTINUE ALONG R34, PASS MELMOTH JOINING R66, PASS ESHOWE, PASS GINGINDLOVID VILL JOIN NZ PPROCEED ALONG NZ PASS BALLITO THEN CONTINUE ALONG THE COAST THEN TURN LEFT INTO UMBERI ROAD AND TURN RIGHT INTO LEOPARD STREET THEN JOIN BEREA ROAD, CONTINUE INTO NEW MARKET TURN INTO OLD FORT ROAD THEN TURN LEFT INTO HABEN TO PASH AND RETURN. RETURN JOURNEY: SAME AS FORWARD JOURNEY 12.9 2100M12100HB10047698 - VRYHEID PLAZA TO PONGOLA FROM VRYHEID PLAZA TAXI RANK INTO STRETCH CRESCENT, TURN LEFT INTO R89, CONTINUE ALONG R69, PASS LOUWSBURG, CONTINUE ALONG R69 THEN TURN LEFT INTO NZ AND PROCEED UNTIL REACHING PONGOLA TAXI RANK, AND RETURN. RETURN. JOURNEY: SAME AS FORWARD. 12.10 2100M12207J810047699 - VRYHEID PLAZA TO PAULPIETTERSBURG. FROM VRYHEID PLAZA TAXI RANK INTO STRETCH CRESCENT ROAD, TURN LEFT INTO R69, TURN LEFT INTO P34/4, CONTINUE WITH THE SAME ROAD AND TURN RIGHT INTO PAULPIETTERSBURG TAXI RANK AND RETURN. RETURN. JOURNEY: SAME AS FORWARD JOURNEY. 12.11 2100M121004P10047700 - VRYHEID PLAZA TAXI RANK AND RETURN. RETURN JOURNEY: SAME AS FORWARD JOURNEY. 12.11 2100M121004P10047700 - VRYHEID PLAZA TAXI RANK AND RETURN. RETURN JOURNEY: SAME AS FORWARD JOURNEY. 12.12 2100M121004P10047700 - VRYHEID PLAZA TAXI RANK AND RETURN. RETURN JOURNEY: SAME AS FORWARD JOURNEY. 12.12 2100M121004P10047700 - VRYHEID PLAZA TAXI RANK TO DUND		R618, PASS NGOME POLICE STATION THEN TURN RIGHT INTO R66, PROCE		
TURN RIGHT INTO MAHLABATHINI THEN PROCEED TO MASHONA TAXI RANK AND RETURN USING THE SAME ROUTE 12.70 2100M121005810047696 - VRYHEID PLAZA TAXI RANK TO EMPANGENI PROM VRYHEID PLAZA TAXI RANK IN VRYHEID INTO STRETCH CRESCENT, TURN LEFT INTO EAST STREET INTO R34 AND CONTINUE WITH THE SAME ROAD, PASS MELMOTH TURN LEFT TO NKWALINI, CONTINUE THE SAME ROAD AND TURN RIGHT INTO EMPANGENI TAXI RANK AND RETURN. RETURN JOURNEY. SAME AS FORWARD JOURNEY. 12.8 2100M12206LS10047697 - VRYHEID PLAZA TAXI RANK TO DURBAN FROM VRYHEID PLAZA TAXI RANK LEFT INTO EAST STREET INTO R34 AND CONTINUE ALONG R34, PASS MELMOTH JOINING R66, PASS ESHOWE, PASS GINGINDLOVU TILL JOIN NE PROCEED ALONG N2, PASS BALLITO THEN CONTINUE ALONG R34, PASS MELMOTH JOINING R66, PASS ESHOWE, PASS GINGINDLOVU TILL JOIN NE PROCEED ALONG N2, PASS BALLITO THEN CONTINUE ALONG R34, PASS MELMOTH JOINING R66, PASS ESHOWE, PASS GINGINDLOVU TILL JOIN NE PROCEED ALONG N2, PASS BALLITO THEN CONTINUE ALONG R34, PASS MELMOTH JOINING R66, PASS ESHOWE, PASS GINGINDLOVU TILL JOIN NE PROCEED ALONG N2, PASS BALLITO THEN CONTINUE ALONG R34, PASS MELMOTH JOINING R66, PASS ESHOWE, PASS GINGINDLOVU TILL JOIN NE PROCEED ALONG N2, PASS BALLITO THEN CONTINUE ALONG R67, PASS LOUWSBURG, CONTINUE ALONG R69, PASS LOUWSBURG, CONTINUE ALONG R69, PASS LOUWSBURG, CONTINUE ALONG R69 THEN TURN LEFT INTO TO AND PROCEED UNTIL REACHING PONGOLA TAXI RANK, AND RETURN. RETURN JOURNEY: SAME AS FORWARD. 12.10 2100M12207J810047699 - VRYHEID PLAZA TAXI RANK AND RETURN. RETURN JOURNEY: SAME AS FORWARD JOURNEY. 12.11 2100M121004P10047700 - VRYHEID PLAZA TAXI RANK AND RETURN. RETURN JOURNEY: SAME AS FORWARD JOURNEY. 12.12 2100M121004P10047700 - VRYHEID PLAZA TAXI RANK AND RETURN. RETURN JOURNEY: SAME AS FORWARD JOURNEY. 12.12 2100M121004P10047700 - VRYHEID PLAZA TAXI RANK AND RETURN. RETURN JOURNEY: SAME AS FORWARD JOURNEY. 12.12 2100M121004P10047700 - VRYHEID PLAZA TAXI RANK AND RETURN. RETURN JOURNEY: SAME AS FORWARD JOURNEY. 12.12 2100M121004P10047604764 - VRYHEID PLAZA TAXI RANK AND RET	12.6	2100M12206YW10047695 - VRYHEID PLAZA TAXI RANK TO MAHLABATHINI		
12.7 2100M121005B10047696 - VRYHEID PLAZA TAXI RANK TO EMPANGENI FROM VRYHEID PLAZA TAXI RANK IN VRYHEID INTO STRETCH CRESCENT, TURN LEFT INTO EAST STREET INTO R34 AND CONTINUE WITH THE SAME ROAD, PASS MELIMOTH TURN LEFT TO NKWALINI, CONTINUE THE SAME ROAD AND TURN RIGHT INTO EMPANGENI TAXI RANK AND RETURN. 12.8 2100M12206LS10047697 - VRYHEID PLAZA TAXI RANK TO DURBAN FROM VRYHEID PLAZA TAXI RANK LEFT INTO EAST STREET INTO R34 AND CONTINUE ALONG R34, PASS MELIMOTH JOINING R66, PASS ESHOWE, PASS GINGINDLOVU TILL JOIN NZ PROCEED ALONG NZ; PASS BALLITO THEN CONTINUE ALONG R34, PASS MELIMOTH JOINING R66, PASS ESHOWE, PASS GINGINDLOVU TILL JOIN NZ PROCEED ALONG NZ; PASS BALLITO THEN CONTINUE ALONG R74 PASS MELIMOTH JOINING R66, PASS ESHOWE, PASS GINGINDLOVU TILL JOIN NZ PROCEED ALONG NZ; PASS BALLITO THEN CONTINUE ALONG R74 PASS MELIMOTH JOINING R66, PASS ESHOWE, PASS GINGINDLOVU TILL JOIN NZ PROCEED ALONG NZ; PASS BALLITO THEN CONTINUE ALONG R74 PASS MELIMOTH JOINING R75 PASS ESHOWE, PASS GINGINDLOVU TILL JOIN NZ PROCEED ALONG NZ; PASS BALLITO THEN CONTINUE ALONG R74 PASS MELIMOTH JOINING NZ PROCEED ALONG NZ; PASS BALLITO THEN CONTINUE ALONG R75 PASS SENDER. 12.9 2100M12100H120169699 - VRYHEID PLAZA TO PONGOLA FROM VRYHEID PLAZA TAXI RANK INTO STRETCH CRESCENT, TURN LEFT INTO R69, CONTINUE ALONG R69, PASS LOUWSBURG, CONTINUE ALONG R69 THEN TURN LEFT INTO NZ AND PROCEED UNTIL REACHING PONGOLA TAXI RANK, AND RETURN. 12.10 2100M12207J810047699 - VRYHEID PLAZA TO PAULPIETTERSBURG. FROM VRYHEID PLAZA TAXI RANK INTO STRETCH CRESCENT ROAD, TURN LEFT INTO R69, TURN LEFT INTO P34/4, CONTINUE WITH THE SAME ROAD AND TURN RIGHT INTO PAULPIETTERSBURG TAXI RANK AND RETURN. RETURN JOURNEY: SAME AS FORWARD JOURNEY. 12.11 2100M12207J810047697-VRYHEID PLAZA TAXI RANK AND RETURN. RETURN JOURNEY: SAME AS FORWARD JOURNEY. 12.12 210M12100F510047694 - VRYHEID PLAZA TAXI RANK TO DUNDEE. FROM VRYHEID PLAZA TAXI RANK INTO CHURCH STREET, INTO R33 TURN RIGHT INTO CHURCH STREET, JOIN R34 BECOMING R33, INTO AND ALONG R33, TURN RIGHT INT				
ROAD, PASS MELMOTH TURN LEFT TO NKWALINI, CONTINUE THE SAME ROAD AND TURN RIGHT INTO EMPANGENI TAXI RANK AND RETURN. RETURN JOURNEY: SAME AS FORWARD JOURNEY. 12.8 2100M12206LS10047697 - VRYHEID PLAZA TAXI RANK TO DURBAN FROM VRYHEID PLAZA TAXI RANK LEFT INTO EAST STREET INTO R34 AND CONTINUE ALONG R34, PASS MELMOTH JOINING R66, PASS ESHOWE, PASS GINGINDLOVU TILL JOIN N2 PROCEED ALONG N2, PASS BALLITO THEN CONTINUE ALONG THE COAST THEN TURN LEFT INTO UMGENI ROAD AND TURN RIGHT INTO LEOPADD STREET THEN JOIN BEREA ROAD, CONTINUE INTO NEW MARKET TURN INTO OLD FORT ROAD THEN TURN LEFT INTO UMGENI ROAD AGAIN INTO NEW DURBAN STATION TAXI RANK AND RETURN. RETURN JOURNEY: SAME AS FORWARD JOURNEY 12.9 2100M12100HB10047698 - VRYHEID PLAZA TO PONGOLA FROM VRYHEID PLAZA TAXI RANK INTO STRETCH CRESCENT, TURN LEFT INTO R69, CONTINUE ALONG R69, PASS LOUWSBURG, CONTINUE ALONG R69 THEN TURN LEFT INTO N2 AND PROCEED UNTIL REACHING PONGOLA TAXI RANK, AND RETURN. RETURN JOURNEY: SAME AS FORWARD. 12.10 12.10 12.10 12.10 12.10 12.11 12.11 12.12 12.12 12.12 12.12 12.12 12.12 12.13 12.14 12.15 12.16 12.16 12.17 12.17 12.18 12.18 12.19 12.19 12.19 12.10 12.10 12.10 12.10 12.10 12.10 12.11 12.11 12.11 12.12 12.12 12.12 12.12 12.12 12.12 12.13 12.14 12.15 12.15 12.16 12.16 12.17 12.18 12.19 12.19 12.19 12.10 12.10 12.10 12.11 12.10 12.11 12.11 12.11 12.12 12.12 12.12 12.12 12.12 12.12 12.13 12.14 12.15 12.16 12.17 12.18 12.18 12.18 12.19 12.19 12.19 12.10 12.10 12.11 12.10 12.11 12.11 12.12 12.12 12.12 12.12 12.12 12.12 12.12 12.12 12.13 12.14 12.15 12.16 12.17 12.18 12.18 12.19 12.19 12.10 12.10 12.10 12.11 12.10 12.11 12.11 12.11 12.11 12.12 12.12 12.12 12.12 12.12 12.12 12.12 12.12 12.13 12.14 12.15 12.15 12.16 12.17 12.18 12.18 12.19 12.19 12.19 12.10 12.10 12.10 12.11 12.10 12.11 12.12 12.12 12.12 12.12 12.13 12.14 12.15 12.15 12.15 12.15 12.15 12.15 12.15 12.15 12.15 12.15 12.	12.7			
FROM VRYHEID PLAZA TAXI RANK LEFT INTO EAST STREET INTO R34 AND CONTINUE ALONG R34. PASS MELMOTH JOINING R66, PASS ESHOWE, PASS GINGNDLOVU TILL JOIN N2 PROCEED ALONG N2, PASS BALLITO THEN CONTINUE ALONG THE COAST THEN TURN LEFT INTO UMGENI ROAD AND TURN RIGHT INTO LEOPARD STREET THEN JOIN BEREA ROAD, CONTINUE INTO NEW MARKET TURN INTO OLD FORT ROAD THEN TURN LEFT INTO UMGENI ROAD AND TURN RIGHT INTO LEOPARD STREET THEN JOIN BEREA ROAD, CONTINUE INTO NEW MARKET TURN INTO OLD FORT ROAD THEN TURN LEFT INTO UMGENI ROAD AGAIN INTO NEW DURBAN STATION TAXI RANK AND RETURN. 12.9 2100M12100HB10047698 - VRYHEID PLAZA TO PONGOLA FROM VRYHEID PLAZA TAXI RANK INTO STRETCH CRESCENT, TURN LEFT INTO R69, CONTINUE ALONG R69, PASS LOUWSBURG, CONTINUE ALONG R69 THEN TURN LEFT INTO N2 AND PROCEED UNTIL REACHING PONGOLA TAXI RANK, AND RETURN. RETURN JOURNEY: SAME AS FORWARD. 12.10 2100M12207JB10047699 - VRYHEID PLAZA TO PAULPIETTERSBURG. FROM VRYHEID PLAZA TAXI RANK INTO STRETCH CRESCENT ROAD, TURN LEFT INTO R69, TURN LEFT INTO P34/4, CONTINUE WITH THE SAME ROAD AND TURN RIGHT INTO PAULPIETTERSBURG TAXI RANK. RETURN. RETURN. FROM VRYHEID PLAZA TAXI RANK, INTO CHURCH STREET, TURN RIGHT INTO EMMET STREET, JOIN R33, CONTINUE WITH THE SAME ROAD AND TURN RIGHT INTO PAULPIETTERSBURG TAXI RANK AND RETURN. RETURN JOURNEY: SAME AS FORWARD JOURNEY. 12.11 2100M121004P10047700 - VRYHEID PLAZA TAXI RANK TO DUNDEE. FROM VRYHEID PLAZA TAXI RANK, TURN RIGHT INTO CHURCH STREET, CONTINUE ALONG CHURCH STREET, JOIN R34 BECOMING R33, INTO AND ALONG R33, TURN RIGHT INTO DUNDEE TAXI RANK AND RETURN. RETURN JOURNEY: SAME AS FORWARD JOURNEY. 12.12 2100M12100F510047694 - VRYHEID PLAZA TAXI RANK TO NEWCASTLE. FROM VRYHEID TAXI RANK INTO CHURCH STREET, INTO R33 TURN RIGHT AT BLOOD RIVER, PASS UTRCHT, THEN TURN LEFT INTO R23 THEN TURN RIGHT INTO NEWCASTLE TAXI RANK AND RETURN.		ROAD, PASS MELMOTH TURN LEFT TO NKWALINI, CONTINUE THE SAME RO		
PASS GINGINDLOVU TILL JOIN N2 PROCEED ALONG N2, PASS BALLITO THEN CONTINUE ALONG THE COAST THEN TURN LEFT INTO UMGENI ROAD AND TURN RIGHT INTO LEPARD STREET THEN JOIN BEREA ROAD, CONTINUE INTO NEW MARKET TURN INTO OLD FORT ROAD THEN TURN LEFT INTO UMGENI ROAD AGAIN INTO NEW DURBAN STATION TAXI RANK AND RETURN. 12.9 12.9 12.9 12.9 12.9 12.9 12.10 12.	12.8	2100M12206LS10047697 - VRYHEID PLAZA TAXI RANK TO DURBAN		
12.9 2100M12100HB10047698 - VRYHEID PLAZA TO PONGOLA FROM VRYHEID PLAZA TAXI RANK INTO STRETCH CRESCENT, TURN LEFT INTO R69, CONTINUE ALONG R69, PASS LOUWSBURG, CONTINUE ALONG R69 THEN TURN LEFT INTO N2 AND PROCEED UNTIL REACHING PONGOLA TAXI RANK, AND RETURN. RETURN JOURNEY: SAME AS FORWARD. 12.10 2100M12207J810047699 - VRYHEID PLAZA TO PAULPIETTERSBURG. FROM VRYHEID PLAZA TAXI RANK INTO STRETCH CRESCENT ROAD, TURN LEFT INTO R69, TURN LEFT INTO P34/4, CONTINUE WITH THE SAME ROAD AND TURN RIGHT INTO PAULPIETTERSBURG TAXI RANK. RETURN. FROM VRYHEID PLAZA TAXI RANK, INTO CHURCH STREET, TURN RIGHT INTO EMMET STREET, JOIN R33, CONTINUE WITH THE SAME ROAD AND TURN RIGHT INTO PAULPIETTERSBURG TAXI RANK AND RETURN. RETURN JOURNEY: SAME AS FORWARD JOURNEY. 12.11 2100M121004P10047700 - VRYHEID PLAZA TAXI RANK TO DUNDEE. FROM VRYHEID PLAZA TAXI RANK, TURN RIGHT INTO CHURCH STREET, CONTINUE ALONG CHURCH STREET, JOIN R34 BECOMING R33, INTO AND ALONG R33, TURN RIGHT INTO DUNDEE TAXI RANK AND RETURN. RETURN JOURNEY: SAME AS FORWARD JOURNEY. 12.12 2100M12100F510047694 - VRYHEID PLAZA TAXI RANK TO NEWCASTLE. FROM VRYHEID TAXI RANK INTO CHURCH STREET, INTO R33 TURN RIGHT AT BLOOD RIVER, PASS UTRCHT, THEN TURN LEFT INTO R23 THEN TURN RIGHT AND JOINING ALLEN STREET, PROCEED INTO NEWCASTLE TAXI RANK AND RETURN.		PASS GINGINDLOVU TILL JOIN N2 PROCEED ALONG N2, PASS BALLITO THE AND TURN RIGHT INTO LEOPARD STREET THEN JOIN BEREA ROAD, CONTI INTO UMGENI ROAD AGAIN INTO NEW DURBAN STATION TAXI RANK AND R	N CONT	INUE ALONG THE COAST THEN TURN LEFT INTO UMGENI ROAD
R69 THEN TURN LEFT INTO N2 AND PROCEED UNTIL REACHING PONGOLA TAXI RANK, AND RETURN. RETURN JOURNEY: SAME AS FORWARD. 12.10 2100M12207J810047699 - VRYHEID PLAZA TO PAULPIETTERSBURG. FROM VRYHEID PLAZA TAXI RANK INTO STRETCH CRESCENT ROAD, TURN LEFT INTO R69, TURN LEFT INTO P34/4, CONTINUE WITH THE SAME ROAD AND TURN RIGHT INTO PAULPIETTERSBURG TAXI RANK. RETURN. FROM VRYHEID PLAZA TAXI RANK, INTO CHURCH STREET, TURN RIGHT INTO EMMET STREET, JOIN R33, CONTINUE WITH THE SAME ROAD AND TURN RIGHT INTO PAULPIETTERSBURG TAXI RANK AND RETURN. RETURN JOURNEY: SAME AS FORWARD JOURNEY. 12.11 2100M121004P10047700 - VRYHEID PLAZA TAXI RANK TO DUNDEE. FROM VRYHEID PLAZA TAXI RANK, TURN RIGHT INTO CHURCH STREET, CONTINUE ALONG CHURCH STREET, JOIN R34 BECOMING R33, INTO AND ALONG R33, TURN RIGHT INTO DUNDEE TAXI RANK AND RETURN. RETURN JOURNEY: SAME AS FORWARD JOURNEY. 12.12 2100M12100F510047694 - VRYHEID PLAZA TAXI RANK TO NEWCASTLE. FROM VRYHEID TAXI RANK INTO CHURCH STREET, INTO R33 TURN RIGHT AT BLOOD RIVER, PASS UTRCHT, THEN TURN LEFT INTO R23 THEN TURN RIGHT AND JOINING ALLEN STREET, PROCEED INTO NEWCASTLE TAXI RANK AND RETURN.	12.9			
12.10 2100M12207J810047699 - VRYHEID PLAZA TO PAULPIETTERSBURG. FROM VRYHEID PLAZA TAXI RANK INTO STRETCH CRESCENT ROAD, TURN LEFT INTO R69, TURN LEFT INTO P34/4, CONTINUE WITH THE SAME ROAD AND TURN RIGHT INTO PAULPIETTERSBURG TAXI RANK. RETURN. FROM VRYHEID PLAZA TAXI RANK, INTO CHURCH STREET, TURN RIGHT INTO EMMET STREET, JOIN R33, CONTINUE WITH THE SAME ROAD AND TURN RIGHT INTO PAULPIETTERSBURG TAXI RANK AND RETURN. RETURN JOURNEY: SAME AS FORWARD JOURNEY. 12.11 2100M121004P10047700 - VRYHEID PLAZA TAXI RANK TO DUNDEE. FROM VRYHEID PLAZA TAXI RANK, TURN RIGHT INTO CHURCH STREET, CONTINUE ALONG CHURCH STREET, JOIN R34 BECOMING R33, INTO AND ALONG R33, TURN RIGHT INTO DUNDEE TAXI RANK AND RETURN. RETURN JOURNEY: SAME AS FORWARD JOURNEY. 2100M12100F510047694 - VRYHEID PLAZA TAXI RANK TO NEWCASTLE. FROM VRYHEID TAXI RANK INTO CHURCH STREET, INTO R33 TURN RIGHT AT BLOOD RIVER, PASS UTRCHT, THEN TURN LEFT INTO R23 THEN TURN RIGHT AND JOINING ALLEN STREET, PROCEED INTO NEWCASTLE TAXI RANK AND RETURN.				
FROM VRYHEID PLAZA TAXI RANK INTO STRETCH CRESCENT ROAD, TURN LEFT INTO R69, TURN LEFT INTO P34/4, CONTINUE WITH THE SAME ROAD AND TURN RIGHT INTO PAULPIETTERSBURG TAXI RANK. RETURN. FROM VRYHEID PLAZA TAXI RANK, INTO CHURCH STREET, TURN RIGHT INTO EMMET STREET, JOIN R33, CONTINUE WITH THE SAME ROAD AND TURN RIGHT INTO PAULPIETTERSBURG TAXI RANK AND RETURN. RETURN JOURNEY: SAME AS FORWARD JOURNEY. 12.11 2100M121004P10047700 - VRYHEID PLAZA TAXI RANK TO DUNDEE. FROM VRYHEID PLAZA TAXI RANK, TURN RIGHT INTO CHURCH STREET, CONTINUE ALONG CHURCH STREET, JOIN R34 BECOMING R33, INTO AND ALONG R33, TURN RIGHT INTO DUNDEE TAXI RANK AND RETURN. RETURN JOURNEY: SAME AS FORWARD JOURNEY. 12.12 2100M12100F510047694 - VRYHEID PLAZA TAXI RANK TO NEWCASTLE. FROM VRYHEID TAXI RANK INTO CHURCH STREET, INTO R33 TURN RIGHT AT BLOOD RIVER, PASS UTRCHT, THEN TURN LEFT INTO R23 THEN TURN RIGHT AND JOINING ALLEN STREET, PROCEED INTO NEWCASTLE TAXI RANK AND RETURN.		RETURN JOURNEY: SAME AS FORWARD.		
AND TURN RIGHT INTO PAULPIETTERSBURG TAXI RANK. RETURN. FROM VRYHEID PLAZA TAXI RANK, INTO CHURCH STREET, TURN RIGHT INTO EMMET STREET, JOIN R33, CONTINUE WITH THE SAME ROAD AND TURN RIGHT INTO PAULPIETTERSBURG TAXI RANK AND RETURN. RETURN JOURNEY: SAME AS FORWARD JOURNEY. 12.11 2100M121004P10047700 - VRYHEID PLAZA TAXI RANK TO DUNDEE. FROM VRYHEID PLAZA TAXI RANK, TURN RIGHT INTO CHURCH STREET, CONTINUE ALONG CHURCH STREET, JOIN R34 BECOMING R33, INTO AND ALONG R33, TURN RIGHT INTO DUNDEE TAXI RANK AND RETURN. RETURN JOURNEY: SAME AS FORWARD JOURNEY. 12.12 2100M12100F510047694 - VRYHEID PLAZA TAXI RANK TO NEWCASTLE. FROM VRYHEID TAXI RANK INTO CHURCH STREET, INTO R33 TURN RIGHT AT BLOOD RIVER, PASS UTRCHT, THEN TURN LEFT INTO R23 THEN TURN RIGHT AND JOINING ALLEN STREET, PROCEED INTO NEWCASTLE TAXI RANK AND RETURN.	12.10	2100M12207J810047699 - VRYHEID PLAZA TO PAULPIETTERSBURG.		
FROM VRYHEID PLAZA TAXI RANK, INTO CHURCH STREET, TURN RIGHT INTO EMMET STREET, JOIN R33, CONTINUE WITH THE SAME ROAD AND TURN RIGHT INTO PAULPIETTERSBURG TAXI RANK AND RETURN. 12.11 2100M121004P10047700 - VRYHEID PLAZA TAXI RANK TO DUNDEE. FROM VRYHEID PLAZA TAXI RANK, TURN RIGHT INTO CHURCH STREET, CONTINUE ALONG CHURCH STREET, JOIN R34 BECOMING R33, INTO AND ALONG R33, TURN RIGHT INTO DUNDEE TAXI RANK AND RETURN. RETURN JOURNEY: SAME AS FORWARD JOURNEY. 12.12 2100M12100F510047694 - VRYHEID PLAZA TAXI RANK TO NEWCASTLE. FROM VRYHEID TAXI RANK INTO CHURCH STREET, INTO R33 TURN RIGHT AT BLOOD RIVER, PASS UTRCHT, THEN TURN LEFT INTO R23 THEN TURN RIGHT AND JOINING ALLEN STREET, PROCEED INTO NEWCASTLE TAXI RANK AND RETURN.			LEFT IN	TO R69, TURN LEFT INTO P34/4, CONTINUE WITH THE SAME ROAD
TURN RIGHT INTO PAULPIETTERSBURG TAXI RANK AND RETURN. RETURN JOURNEY: SAME AS FORWARD JOURNEY. 2100M121004P10047700 - VRYHEID PLAZA TAXI RANK TO DUNDEE. FROM VRYHEID PLAZA TAXI RANK, TURN RIGHT INTO CHURCH STREET, CONTINUE ALONG CHURCH STREET, JOIN R34 BECOMING R33, INTO AND ALONG R33, TURN RIGHT INTO DUNDEE TAXI RANK AND RETURN. RETURN JOURNEY: SAME AS FORWARD JOURNEY. 2100M12100F510047694 - VRYHEID PLAZA TAXI RANK TO NEWCASTLE. FROM VRYHEID TAXI RANK INTO CHURCH STREET, INTO R33 TURN RIGHT AT BLOOD RIVER, PASS UTRCHT, THEN TURN LEFT INTO R23 THEN TURN RIGHT AND JOINING ALLEN STREET, PROCEED INTO NEWCASTLE TAXI RANK AND RETURN.		RETURN.		
FROM VRYHEID PLAZA TAXI RANK, TURN RIGHT INTO CHURCH STREET, CONTINUE ALONG CHURCH STREET, JOIN R34 BECOMING R33, INTO AND ALONG R33, TURN RIGHT INTO DUNDEE TAXI RANK AND RETURN. RETURN JOURNEY: SAME AS FORWARD JOURNEY. 2100M12100F510047694 - VRYHEID PLAZA TAXI RANK TO NEWCASTLE. FROM VRYHEID TAXI RANK INTO CHURCH STREET, INTO R33 TURN RIGHT AT BLOOD RIVER, PASS UTRCHT, THEN TURN LEFT INTO R23 THEN TURN RIGHT AND JOINING ALLEN STREET, PROCEED INTO NEWCASTLE TAXI RANK AND RETURN.		TURN RIGHT INTO PAULPIETTERSBURG TAXI RANK AND RETURN.	ТО ЕММ	ET STREET, JOIN R33, CONTINUE WITH THE SAME ROAD AND
ALONG R33, TURN RIGHT INTO DUNDEE TAXI RANK AND RETURN. RETURN JOURNEY: SAME AS FORWARD JOURNEY. 12.12 2100M12100F510047694 - VRYHEID PLAZA TAXI RANK TO NEWCASTLE. FROM VRYHEID TAXI RANK INTO CHURCH STREET, INTO R33 TURN RIGHT AT BLOOD RIVER, PASS UTRCHT, THEN TURN LEFT INTO R23 THEN TURN RIGHT AND JOINING ALLEN STREET, PROCEED INTO NEWCASTLE TAXI RANK AND RETURN.	12.11	2100M121004P10047700 - VRYHEID PLAZA TAXI RANK TO DUNDEE.		
12.12 2100M12100F510047694 - VRYHEID PLAZA TAXI RANK TO NEWCASTLE. FROM VRYHEID TAXI RANK INTO CHURCH STREET, INTO R33 TURN RIGHT AT BLOOD RIVER, PASS UTRCHT, THEN TURN LEFT INTO R23 THEN TURN RIGHT AND JOINING ALLEN STREET, PROCEED INTO NEWCASTLE TAXI RANK AND RETURN.			ONTINUE	ALONG CHURCH STREET, JOIN R34 BECOMING R33, INTO AND
FROM VRYHEID TAXI RANK INTO CHURCH STREET, INTO R33 TURN RIGHT AT BLOOD RIVER, PASS UTRCHT, THEN TURN LEFT INTO R23 THEN TURN RIGHT AND JOINING ALLEN STREET, PROCEED INTO NEWCASTLE TAXI RANK AND RETURN.				
RIGHT AND JOINING ALLEN STREET, PROCEED INTO NEWCASTLE TAXI RANK AND RETURN.	12.12	2100M12100F510047694 - VRYHEID PLAZA TAXI RANK TO NEWCASTLE.		
RETURN JOURNEY: SAME AS FORWARD JOURNEY.				
		RETURN JOURNEY: SAME AS FORWARD JOURNEY.		



LGKZNG12-2019-JUN

REGION: ALL

1)	Application Number: APP0112393	2)	Gazette Number: LGKZNG12-2019-JUN
3)	Applicant: ET PHENYANE	4)	Applicant Address:
	ID NO. 4811300231087 Association: VRYHEID TAXI ASSOCIATION		P.O BOX 221 VRYHEID
			3100
5)	Existing Licence Holder: NB PHENYANE ID NO. 4109305279080	6)	Existing Licence Holder Address: P O BOX 221 VRYHEID KWAZULU NATAL
			3100
7)	Type of application: DECEASED TRANSFER	8)	Operating Licence Number: LGKZN0803000764
9)	Vehicle Type: MINIBUS	10)	1 X 15 (SEATED) + 0 (STANDING)
11)	Region: ZULULAND		
12.1	2209R32209R300047992 - CHARTER SERVICE	1	
	FROM VRYHEID TAXI RANK TO POINTS WITHIN THE PROVINCE OF KW	/AZULU-NATAI	_ AND RETURN.
12.2	2207J52100FK10047693 - VRYHEID PLAZA TAXI RANK TO NONGOMA		
	FROM VRYHEID PLAZA TAXI RANK INTO STRETCH CRESCENT ROAD, R618, PASS NGOME POLICE STATION THEN TURN RIGHT INTO R66, PROUTE	TURN LEFT IN ROCEED ALON	TO R66, CONTINUE WITH THE SAME ROAD, TURN RIGHT INTO NG R66 INTO NONGOMA TAXI RANK AND RETURN USING THE SAME
12.3	2100M12206YW10047695 - VRYHEID PLAZA TAXI RANK TO MAHLABATH	HINI	
	FROM PLAZA TAXI RANK INTO CHURCH STREET, INTO R34 CONTINUE TURN RIGHT INTO MAHLABATHINI THEN PROCEED TO MASHONA TAX		
12.4	2100M121005B10047696 - VRYHEID PLAZA TAXI RANK TO EMPANGENI		
	FROM VRYHEID PLAZA TAXI RANK IN VRYHEID INTO STRETCH CRESC ROAD, PASS MELMOTH TURN LEFT TO NKWALINI, CONTINUE THE SAN RETURN JOURNEY: SAME AS FORWARD JOURNEY.		
12.5	2100M12206LS10047697 - VRYHEID PLAZA TAXI RANK TO DURBAN		
	FROM VRYHEID PLAZA TAXI RANK LEFT INTO EAST STREET INTO R34 PASS GINGINDLOVU TILL JOIN N2 PROCEED ALONG N2, PASS BALLITO AND TURN RIGHT INTO LEOPARD STREET THEN JOIN BEREA ROAD, CINTO UMGENI ROAD AGAIN INTO NEW DURBAN STATION TAXI RANK A RETURN JOURNEY: SAME AS FORWARD JOURNEY	O THEN CONT	INUE ALONG THE COAST THEN TURN LEFT INTO UMGENI ROAD
12.6	2100M12100HB10047698 - VRYHEID PLAZA TO PONGOLA		
	FROM VRYHEID PLAZA TAXI RANK INTO STRETCH CRESCENT, TURN I R69 THEN TURN LEFT INTO N2 AND PROCEED UNTIL REACHING PONC		
	RETURN JOURNEY: SAME AS FORWARD.		
12.7	2100M12207J810047699 - VRYHEID PLAZA TO PAULPIETTERSBURG.		
	FROM VRYHEID PLAZA TAXI RANK INTO STRETCH CRESCENT ROAD, AND TURN RIGHT INTO PAULPIETTERSBURG TAXI RANK.	TURN LEFT IN	TO R69, TURN LEFT INTO P34/4, CONTINUE WITH THE SAME ROAD
	RETURN.		
	FROM VRYHEID PLAZA TAXI RANK, INTO CHURCH STREET, TURN RIGI TURN RIGHT INTO PAULPIETTERSBURG TAXI RANK AND RETURN. RETURN JOURNEY: SAME AS FORWARD JOURNEY.	HT INTO EMM	ET STREET, JOIN R33, CONTINUE WITH THE SAME ROAD AND
12.8	2100M121004P10047700 - VRYHEID PLAZA TAXI RANK TO DUNDEE.		
	FROM VRYHEID PLAZA TAXI RANK, TURN RIGHT INTO CHURCH STREE ALONG R33, TURN RIGHT INTO DUNDEE TAXI RANK AND RETURN.	ET, CONTINUE	ALONG CHURCH STREET, JOIN R34 BECOMING R33, INTO AND
	RETURN JOURNEY: SAME AS FORWARD JOURNEY.		
12.9	2100M12100F510047694 - VRYHEID PLAZA TAXI RANK TO NEWCASTLE		
	FROM VRYHEID TAXI RANK INTO CHURCH STREET,INTO R33 TURN RIGHT AND JOINING ALLEN STREET, PROCEED INTO NEWCASTLE TAX		
	RETURN JOURNEY: SAME AS FORWARD JOURNEY.		



LGKZNG12-2019-JUN

REGION: ALL

1)	Application	Number:	APP01	12394
----	-------------	---------	-------	-------

3) Applicant: ET PHENYANE

ID NO. 4811300231087 Association: VRYHEID TAXI ASSOCIATION

Existing Licence Holder: NB PHENYANE 5)

ID NO. 4109305279080

Gazette Number: LGKZNG12-2019-JUN 2)

4) **Applicant Address:** PO. BOX 221 VRYHEID

3100

Existing Licence Holder Address:

P O BOX 221 VRYHEID KWAZULU NATAL

Type of application: DECEASED TRANSFER 7)

Vehicle Type: MINIBUS 9) Region: ZULULAND 11)

Operating Licence Number: LGKZN0803000943 8)

1 X 14 (SEATED) + 0 (STANDING) 10)

12.1 2100M12100M100047987 - VRYHEID PLAZA TO SKOLBERG

> FROM VRYHEID PLAZA TAXI RANK INTO CHURCH STREET, TURN RIGHT INTO EMMET STREET, JOIN R33, CONTINUE WITH THE SAME ROAD AND TURN LEFT INTO SKOLBERG TAXI RANK AND RETURN.

12.2

FROM VRYHEID PLAZA TAXI RANK, INTO UTRECHT STREET, CONTINUE WITH THE SAME ROAD AND JOIN P34/4 CONTINUE WITH THE SAME ROAD AND TURN LEFT INTO D349 TO ZUNGWINI TAXI RANK AND RETURN.
CONDITION:

PICKING UP OR SETTING DOWN OF PASSENGERS ONLY PERMITTED AT RANKS AND AUTHORISED TAXI STOPS.



LGKZNG12-2019-JUN

REGION: ALL

	AND ALL	Province of KwaZulu-Natal		REGION: ALL
1)	Application Num	iber: APP0112395	2)	Gazette Number: LGKZNG12-2019-JUN
3)	Applicant: ET PI ID NO. 48113002 Association: VR		4)	Applicant Address: PO. BOX 221 VRYHEID 3100
5)	Existing Licence ID NO. 41093052	B Holder: NB PHENYANE 79080	6)	Existing Licence Holder Address: P O BOX 221 VRYHEID KWAZULU NATAL
7)	Type of applicat	ion: DECEASED TRANSFER	8)	3100 Operating Licence Number: LGKZN0803001345
9)	Vehicle Type: M		10)	1 X 15 (SEATED) + 0 (STANDING)
11)	Region: ZULULA	ND	,	
12.1	2100M12206KG1	0047701 - VRYHEID PLAZA TAXI RANK TO MSAHWENI TA	XI RANK	
		CONTINUE AND TURN RIGHT INTO P274, CONTINUE AN		A TAXI RANK IN VRYHEID INTO STRETCH CRESCENT ROAD, TURN YATHI POST OFFICE AND CONTINUE TO MSAHWENI STORE TAXI
12.2	2100M12100M10	0047987 - VRYHEID PLAZA TO SKOLBERG		
		PLAZA TAXI RANK INTO CHURCH STREET, TURN RIGHT BERG TAXI RANK AND RETURN.	INTO EMME	ET STREET, JOIN R33, CONTINUE WITH THE SAME ROAD AND TURN
12.3	2207J62207J5000	047989 - BHEKUZULU TO VRYHEID		
	THE SAME ROAD) AND JOIN CHURCH STREET, CONTINUE WITH SAME RO INTO SOUTH STREET, CONTINUE WITH THE SAME ROA	DAD AND TU	ITO R69, TURN RIGHT INTO STRETCH CRESCENT , CONTINUE WITH IRN LEFT INTO WEST STREET, CONTINUE WITH THE SAME ROAD N RIGHT INTO STRETCH CRESCENT AND TURN LEFT INTO
12.4	2207J52209R300	047990 - VRYHEID PLAZA TO ZUNGWINI		
	TURN LEFT INTO CONDITION:	PLAZA TAXI RANK, INTO UTRECHT STREET, CONTINUE) D349 TO ZUNGWINI TAXI RANK AND RETURN. SETTING DOWN OF PASSENGERS ONLY PERMITTED AT		AME ROAD AND JOIN P34/4 CONTINUE WITH THE SAME ROAD AND
12.5	_	047986 - VRYHEID PLAZA TO DANNY DALTON		
		PLAZA TAXI RANK INTO CHURCH STREET, CONTINUE W	VITH THE SA	ME ROAD, JOIN R34, CONTINUE WITH THE SAME ROAD, TO DANNY
12.6	_	047993 - VRYHEID TO SKHWEBEZI		
		PLAZA TAXI RANK INTO CRESCENT ROAD TURN LEFT II HT INTO SKHWEBEZI TAXI RANK DIRECT AND RETURN.	NTO R69 CO	NTINUE WITH THE SAME ROAD THEN TURN RIGHT INTO R618
12.7	2207J52207l8001	91940 - VRYHEID PLAZA TAXI RANK TO LAKE SIDE.		
	WITH THE SAME TURN RIGHT IN	ROAD AND TURN INTO SOUTH STREET, CONTINUE WIT	TH THE SAMI AND COME	WITH THE SAME ROAD TURN LEFT INTO WEST STREET, CONTINUE E ROAD TURN RIGHT INTO EAST STREET, CONTINUE AND JOIN R34 BACK TO R43 AND TURN RIGHT INTO STRECT CRESCENT
12.8	2207J62207J500	192577 - BHEKUZULU TAXI RANK TO VRYHEID.		
	AND TURN RIGH TURN LEFT INTO	T INTO VRYHEID PLAZA TAXI RANK DIRECT AND RETUF	RN, TURN RIC TURN LEFT	NT CONTINUE WITH THE SAME ROAD AND JOIN CHURCH STREET, GHT INTO CHURCH STREET, CONTINUE WITH THE SAME ROAD INTO SOUTH STREET, CONTINUE WITH THE SAME ROAD AND IRECT AND RETURN.
12.9	2100M11000FT10	0047692 - VRYHEID TO WANDERERS & WOLMARANS (W	ANDERERS &	& WOLMARANS)
	STREET, LEFT IN PASSING GREYL	ITO JOUBERT STREET, THEN RIGHT AGAIN INTO PIENA	AR STREET, OIN N3 PAS	REET, INTO R34 AND TURN RIGHT INTO N11 INTO LAINGSNEK IN VOLKRUST, THEN CONTINUE WITH R23 PAST STANDERTON, SING HEIDELBERG TURN LEFT TO M2 WEST,TURN INTO RISSIK URG, AND RETURN USING THE SAME ROUTE
12.10	2207J52202DH10	121011 - VRYHEID TO LADYSMITH		
	PASS GLENCOE			OME R33 CONTINUE WITH SAME ROAD PASS DUNDEE JOIN R602 WITH THE SAME ROAD UNTIL REACHING LADYSMITH TAXI RANK,
12.11	2207J51205GJ10	176473 - VRYHEID TO JOHANNESBURG		
	PROCEED WITH BETHAL AND JO	R33 AND TURN LEFT INTO N2 CONTINUE WITH N2 INTO IN N17,CONTINUE AND PASS LEANDRA, PROCEED WITH INTO RISSIK STREET, INTO DE VILLIERS INTO WANDERI	PIET RETIE	69 TURN LEFT INTO P34/4 CONTINUE WITH PAULPIETERSBURG F CONTINUE WITH N2 INTO ERMELO, CONTINUE WITH N2 PASS SPRINGS PASS TOLL GATE AND JOIN N3 PROCEED WITH N3 JOIN T TAXI RANK IN JOHANNESBURG RETURN JOURNEY SAME AS
12.12	2207J52100FK10	047693 - VRYHEID PLAZA TAXI RANK TO NONGOMA		
				TO R66, CONTINUE WITH THE SAME ROAD, TURN RIGHT INTO NG R66 INTO NONGOMA TAXI RANK AND RETURN USING THE SAME



RETURN JOURNEY: SAME AS FORWARD JOURNEY.

GAZETTE

	STATE STATE	Province of KwaZulu-Natal	REGION: ALL
12.13	2100M12206YW1	10047695 - VRYHEID PLAZA TAXI RANK TO MAHLABATHINI	
	FROM PLAZA TA	AXI RANK INTO CHURCH STREET, INTO R34 CONTINUE WITH THE S TO MAHLABATHINI THEN PROCEED TO MASHONA TAXI RANK AND	
12.14	2100M121005B1	10047696 - VRYHEID PLAZA TAXI RANK TO EMPANGENI	
	ROAD, PASS ME	D PLAZA TAXI RANK IN VRYHEID INTO STRETCH CRESCENT, TURN ELMOTH TURN LEFT TO NKWALINI, CONTINUE THE SAME ROAD AN NEY: SAME AS FORWARD JOURNEY.	LEFT INTO EAST STREET INTO R34 AND CONTINUE WITH THE SAME ID TURN RIGHT INTO EMPANGENI TAXI RANK AND RETURN.
12.15	2100M12206LS1	0047697 - VRYHEID PLAZA TAXI RANK TO DURBAN	
	PASS GINGINDL AND TURN RIGH INTO UMGENI R	D PLAZA TAXI RANK LEFT INTO EAST STREET INTO R34 AND CONTI LOVU TILL JOIN N2 PROCEED ALONG N2, PASS BALLITO THEN CON HTI INTO LEOPARD STREET THEN JOIN BEREA ROAD, CONTINUE IN ROAD AGAIN INTO NEW DURBAN STATION TAXI RANK AND RETURN NEY: SAME AS FORWARD JOURNEY	ITINUE ALONG THE COAST THEN TURN LEFT INTO UMGENI ROAD ITO NEW MARKET TURN INTO OLD FORT ROAD THEN TURN LEFT
12.16	2100M12100HB1	10047698 - VRYHEID PLAZA TO PONGOLA	
) PLAZA TAXI RANK INTO STRETCH CRESCENT, TURN LEFT INTO R N LEFT INTO N2 AND PROCEED UNTIL REACHING PONGOLA TAXI R	69, CONTINUE ALONG R69, PASS LOUWSBURG, CONTINUE ALONG FANK, AND RETURN.
	RETURN JOURN	NEY: SAME AS FORWARD.	
12.17	2100M12207J810	0047699 - VRYHEID PLAZA TO PAULPIETTERSBURG.	
) PLAZA TAXI RANK INTO STRETCH CRESCENT ROAD, TURN LEFT I HT INTO PAULPIETTERSBURG TAXI RANK.	INTO R69, TURN LEFT INTO P34/4, CONTINUE WITH THE SAME ROAD
	RETURN.		
	TURN RIGHT IN) PLAZA TAXI RANK, INTO CHURCH STREET, TURN RIGHT INTO EMI TO PAULPIETTERSBURG TAXI RANK AND RETURN. NEY: SAME AS FORWARD JOURNEY.	MET STREET, JOIN R33, CONTINUE WITH THE SAME ROAD AND
12.18	2100M121004P1	10047700 - VRYHEID PLAZA TAXI RANK TO DUNDEE.	
) PLAZA TAXI RANK, TURN RIGHT INTO CHURCH STREET, CONTINU IRN RIGHT INTO DUNDEE TAXI RANK AND RETURN.	JE ALONG CHURCH STREET, JOIN R34 BECOMING R33, INTO AND
	RETURN JOURN	NEY: SAME AS FORWARD JOURNEY.	
12.19	2207J52100M100	0047988 - VRYHEID PLAZA TO HLOBANE.	
	FROM VRYHEID TAXI RANK.	D PLAZA TAXI RANK INTO STRETCH CRESCENT ROAD, TURN LEFT I	INTO R69 AND TURN RIGHT INTO P49 AND PROCEED TO HLOBANE
12.20	2207J52207GY10	0121010 - VRYHEID TO NQUTHU.	
		D TAXI RANK INTO CHURCH STREET AND JOIN R34,CONTINUE WITH WITH THE SAME ROAD AND TURN LEFT INTO NQUTHU TAXI RANK.	
	RETURN JOURN	NEY: SAME AS FORWARD JOURNEY.	
	TURN RIGHT IN		EAST STREET AND JOIN R34 CONTINUE WITH THE SAME ROAD AND ONTINUE PASS MONDLO AND TURN LEFT INTO P54 CONTINUE WITH
	RETURN JOURN	NEY SAME AS FORWARD JOURNEY.	
12.21	2207J52207EP10	0121012 - VRYHEID TO NKANDLA.	
	BLOODRIVER,CO	D PLAZA TAXI RANK INTO CHURCH STREET,AND JOIN R34,CONTINU CONTINUE WITH THE SAME ROAD PASS NQUTHU CONTINUE WITH E ROAD UNTIL NKANDLA TAXI RANK.	JE WITH THE SAME ROAD AND TURN LEFT INTO P54 AT THE SAME ROAD AND TURN RIGHT INTO FORT LUWIS,CONTINUE
	RETURN JOURN	NEY: SAME AS FORWARD JOURNEY.	
12.22	2100M12100F510	0047694 - VRYHEID PLAZA TAXI RANK TO NEWCASTLE.	
) TAXI RANK INTO CHURCH STREET,INTO R33 TURN RIGHT AT BLO NING ALLEN STREET, PROCEED INTO NEWCASTLE TAXI RANK AND	



LGKZNG12-2019-JUN

REGION: ALL

Application Number: APP0112409 Gazette Number: LGKZNG12-2019-JUN 1) 2) 3) Applicant: BS CELE 4) Applicant Address: ID NO. 5505155680088 P O BOX 1975 PORT SHEPSTONE Association: ZAMUKUKHANYA TAXI OWNERS ASSOCIATION 4240 Existing Licence Holder: NOT APPLICABLE **Existing Licence Holder Address:** 5) 6) **ID NO. NOT APPLICABLE** NOT APPLICABLE

7) Type of application: NEW OPERATING LICENCE 8) Operating Licence Number: NOTAVAILABLE

9) Vehicle Type: MINIBUS 10) 1 X 15 (SEATED) + 0 (STANDING)

11) Region: UGU-OGWINI

12.1 | 122067A22067A00051981 - PORT SHEPSTONE TO MBOTSHE

FROM PORT SHEPSTONE APPROVED TAXI RANK INTO RYDER STREET TURN RIGHT INTO PORT SHEPSTONE OLD MAIN ROAD CR 107 AND PROCEED TO MBOTSHE AREA. OFF LOAD AND RETURN ALONG FORWARD ROUTE IN REVERSE.

12.2 22067A22067A00051983 - PORT SHEPSTONE TO MGANKA

EDOM DODT SHEPSTONE ADDROVED TAXLED AND DODE STREET THEN DIGHT INTO DODE SHEPSTONE OLD MAIN DOAD CD 107 DDOCED

FROM PORT SHEPSTONE APPROVED TAXI RANK INTO RYDER STREET TURN RIGHT INTO PORT SHEPSTONE OLD MAIN ROAD CR 107 PROCEED ALONG R107 AND PASS BHOBHOYI TURN LEFT INTO D1014 AND PROCEED TO MGANKA. OFF LOAD, LOAD AND RETURN ALONG FORWARD ROUTE IN REVERSE.

12.3 KZPRERC2717062 - MURCHISON (REHOBOTH) TO PORT SHEPSTONE

FROM MURCHISON TAXI RANK TURN RIGHT INTO MAIN HARDING ROAD AND TURN RIGHT INTO D412 ESPERANZER DRIVE PICK AND DROP TO REHOBOTH AND RETURN BACK INTO MAIN HARDING ROAD PROCEED TO MARBURG AND TURN LEFT INTO NELSON MANDELA DRIVE PICK AND DROP ALONG THE WAY TURN RIGHT INTO RYDER STREET ANOTHER RIGHT INTO DENNIS SHEPSTONE ROAD AND LEFT INTO CORNER STREET PROCEED AND TURN PROCEED TO PASS MARBURG AND TURN LEFT INTO NELSON MANDELA DRIVE PICK AND DROP ALONG THE WAY TURN RIGHT INTO RYDER STREET ANOTHER RIGHT INTO DENNIS SHEPSTONE ROAD AND LEFT INTO CORNER STREET PROCEED AND TURN RIGHT INTO BAZLEY CROSS R102 AND TURN LEFT INTO SINCLAIR ROAD PICK AND DROP INTO ORIBI PLAZA THEN PROCEED INTO AIKEN STREET TURN LEFT ON NELSON MANDELA DRIVE THEN RIGHT INTO RYDER STREET PROCEED INTO PORT SHEPSTONE TAXI RANK AND RETURN BACK USING THE SAME ROUTES AS DESCRIBED.

12.4 KZPRERC2717111 - MURCHISON (ORIBI FLATS) TO PORT SHEPSTONE

FROM MURCHISON TAXI RANK TURN LEFT INTO MAIN HARDING ROAD AND TURN LEFT INTO P262 ORIBI FLATS PICK AND DROP PROCEED TO IDWALA MILLS AND RETURN AND TURN LEFT INTO MAIN HARDING ROAD PROCEED TO MARBURG TURN LEFT TO NELSON MANDELA DRIVE.

12.5 KZPRERC2717160 - MURCHISON (MADAKANE) TO PORT SHEPSTONE

FROM MURCHISON TAXI RANK TURN RIGHT INTO MAIN HARDING ROAD THEN LEFT INTO D1098 INTO MADAKANE AREA PICK AND DROP ALONG THE WAY AND RETURN BACK INTO HARDING MAIN ROAD TURN RIGHT PROCEED INTO MARBURG PICK AND DROP. TURN LEFT INTO NELSON MANDELA DRIVE PICK AND DROP ALONG THE WAY TURN RIGHT INTO RYDER STREET ANOTHER RIGHT INTO DENNIS SHEPSTONE ROAD LEFT INTO CORNER STREET PROCEED AND TURN RIGHT INTO BAZLEY CROSS R102 AND TURN LEFT INTO SINCLAIR ROAD PICK AND DROP INTO ORIBI PLAZA THEN PROCEED INTO AIKEN STREET TURN LEFT ON NELSON MANDELA DRIVE THEN RIGHT IN RYDER STREET PROCEED INTO PORT SHEPSTONE TAXI RANK AND RETURN BACK USING THE SAME ROUTES AS DESCRIBED.

12.6 KZPRERC2717209 - MURCHISON (JESUS) TO PORT SHEPSTONE

FROM MURCHISON TAXI RANK TURN LEFT INTO MAIN HARDING ROAD AND TURN LEFT INTO KWANGWABE PROCEEDING INTO JESUS LOCATION PICK AND DROP INTO SASTI ROAD AND TURN LEFT INTO DAIRY ROAD CROSS P464 INTO PROTEA ROAD THEN TURN LEFT INTO NELSON MANDELA DRIVE PICK AND DROP ALONG THE WAY TURN RIGHT INTO DYDER STREET ANOTHER RIGHT INTO DENNIS SHEPSTONE ROAD AND LEFT INTO CORNER STREET PROCEED AND TURN RIGHT INTO BAZLEY CROSS R102 AND TURN LEFT INTO SINCLAIR ROAD PICK AND DROP INTO ORIBI PLAZA THEN PROCEED INTO AIKEN STREET TURN LEFT ON NELSON MANDELA DRIVE THEN RIGHT INTO RYDER STREET PROCEED INTO PORT SHEPSTONE TAXI RANK AND RETURN BACK USING THE SAME ROUTES AS DESCRIBED.

12.7 KZPRERC2717258 - MURCHISON TO (MBOTSHA) TO PORT SHEPSTONE (ALTERNATIVE)

FROM MURCHISON TAXI RANK TURN LEFT INTO MAIN HARDING ROAD AND TURN RIGHT INTO D1014 PICK AND DROP PROCEED INTO MBOTSHA PASSING MGANKA AND TURN BACK INTO MAIN HARDING ROAD PROCEED INTO MARBURG TURN LEFT INTO NELSON MANDELA DRIVE AND PICK AND DROP ALONG THE WAY TURN RIGHT INTO RYDER STREET ANOTHER RIGHT INTO DENNIS SHEPSTONE ROAD AND LEFT INTO CORNER STREET PROCEED AND TURN RIGHT INTO BAZLEY CROSS R102 AND TURN LEFT INTO SINCLAIR ROAD PICK AND DROP INTO ORIBI PLAZA THEN PROCEED INTO AIKEN STREET TURN LEFT ON NELSON MANDELA DRIVE THEN RIGHT INTO RYDER STREET PROCEED INTO PORT SHEPSTONE TAXI RANK AND RETURN BACK USING THE SAME ROUTES AS DESCRIBED.

12.8 KZPRERC2717307 - MURCHISON TO IZINGOLWENI

MURCHISON TAXI RANK TURN RIGHT INTO MAIN HARDING ROAD AND PROCEED ALONG MAIN HARDING ROAD DROP ALONG THE WAY TURN LEFT INTO IZINGOLWENI AND RIGHT P284 IZINGOLWENI TAXI RANK. RETURN BACK WITH NO PASSENGER USING THE SAME ROUTES AS DESCRIBED.

12.9 KZPRERC2717356 - MURCHISON TO PORT SHEPSTONE

FROM MURCHISON TAXI RANK TURN LEFT INTO MAIN HARDING ROAD PICK AND DROP MAVESHE, CROSS ROADS, NKONKA, KWASTHOLE, KING, MASHEMBENI, GANYAZA, NDUNENI, NOBAMBA, JOJI, ABC, NGWABE, NYENYEZI, MERLEWOOD, MARBURG PROCEED ALONG TURN LEFT INTO NELSON MANDELA DRIVE PICK AND DROP ALONG THE WAY TURN RIGHT INTO THE STREET ANOTHER RIGHT INTO DENNIS SHEPSTONE ROAD AND LEFT INTO CORNER STREET PROCEED AND TURN RIGHT INTO BAZLEY CROSS R102 AND TURN LEFT INTO SINCLAIR ROAD PICK AND DROP INTO ORIBI PLAZA THEN PROCEED INTO AIKEN STREET TURN LEFT ON NELSON MANDELA DRIVE THEN RIGHT INTO RYDER STREET PORT SHEPSTONE TAXI RANK AND RETURN BACK USING THE SAME ROUTES AS DESCRIBED WITH PASSENGERS.

12.10 KZPRERC2717405 - MURCHISON (ILLOVO MILLS) TO PORT SHEPSTONE

FROM MURCHISON TAXI RANK LEFT INTO MAIN HARDING ROAD PROCEED INTO MARBURG PICK AND DROP TURN LEFT INTO LEFT INTO P464
PROCEED INTO ILLOVO MILLS AND TURN LEFT INTO PELICAN ROAD AND TURN RIGHT INTO ALBERSVILLE ROAD AND LEFT INTO MEMORIAL ROAD
PROCEED INTO REYNOLDS STREET AND TURN RIGHT INTO NELSON MANDELA DRIVE PICK AND DROP ALONG THE WAY TURN RIGHT INTO RYDER
STREET ANOTHER RIGHT INTO DENNIS SHEPSTONE ROAD AND LEFT INTO CORNER STREET PROCEED AND TURN RIGHT INTO BAZLEY CROSS R102
AND TURN LEFT INTO SINCLAIR ROAD PICK AND DROP INTO ORIBI PLAZA THEN PROCEED INTO AIKEN STREET TURN LEFT INTO -NELSON MANDELA
DRIVE THEN RIGHT INTO RYDER STREET PROCEED INTO PORT SHEPSTONE TAXI RANK AND RETURN BACK USING THE SAME ROUTES AS
DESCRIBED.



LGKZNG12-2019-JUN REGION: ALL

12.11 KZPRERC2717454 - MURCHISON (MKHOLOMBE) TO PORT SHEPSTONE

FROM MURCHISON TAXI RANK TURN LEFT INTO MAIN HARDING ROAD AND TURN LEFT INTO MKHOLOMBE RETURN BACK INTO CROSS MAIN HARDING ROAD INTO PALM ROAD (MERLEWOOD) AND TURN RIGHT (UNKNOWN ROAD) BACK INTO MAIN HARDING ROAD PROCEED TO PASS MARBURG AND TURN LEFT INTO NELSON MANDELA DRIVE PICK AND DROP ALONG THE WAY TURN RIGHT INTO RYDER STREET ANOTHER RIGHT INTO DENNIS SHEPSTONE ROAD AND LEFT INTO CORNER STREET PROCEED AND TURN RIGHT INTO BAZLEY CROSS R102 AND TURN LEFT INTO SINCLAIR ROAD PICK AND DROP INTO ORIBI PLAZA THEN PROCEED INTO AIKEN STREET TURN LEFT ON NELSON MANDELA DRIVE THEN RIGHT INTO RYDER STREET PROCEED INTO PORT SHEPSTONE TAXI RANK AND RETURN BACK USING THE SAME ROUTES AS DESCRIBED.



LGKZNG12-2019-JUN

REGION: ALL

1)	Application Number: APP0112411	2)	Gazette Number: LGKZNG12-2019-JUN
3)	Applicant: NM MNGOMA ID NO. 8205085720081 Association: GINGINDLOVU TAXI ASSOCIATION	4)	Applicant Address: P O BOX 350 MTUNZINI 3867
5)	Existing Licence Holder: G NGEMA ID NO. 6410205262087	6)	Existing Licence Holder Address: P.O. BOX 37554 ESIKHAWINI
_,	Time of amplication, NORMAL TRANSFER	•	3880
7)	Type of application: NORMAL TRANSFER Vehicle Type: MINIBUS	8)	Operating Licence Number: LGKZN0703001322 1 X 13 (SEATED) + 0 (STANDING)
9) 11)	Region: UTHUNGULU	10)	1 X 13 (SEATED) + 0 (STANDING)
12.1	2206WA2100CQ00048955 - GINGINDLOVU TO MANDINI		
12.1	FROM GINGINDLOVU TAXI RANK TAKE RIGHT REACH R102 PROCEED PASS PROCEED TURN RIGHT TO GCALEKA, PROCEED TAKE RIGHT UNTIL YOU R PASSENGERS DIRECT AND RETURN ALONG THE SAME ROUTE.		
12.2	21005H2100JU10048956 - GINGINDLOVU TO STANGER		
	FROM GINGINDLOVU TAXI RANK R102, TAKE RIGHT OFF RAMP PROCEED T TUGELA RIVER, TAKE GREYTOWN ROAD R74, TAKE RIGHT, REACH KING S LOAD THE PASSENGERS DIRECT AND RETURN ALONG THE SAME ROUTE.	UGELA I HAKA RO	MOUTH, MANDINI 25, TURN LEFT, TURN RIGHT, R102, CROSS IAD, TURN LEFT REACH STANGER TAXI RANK, OFF LOAD AND
12.3	21005H21004R10048957 - GINGINDLOVU TO DURBAN		
	FROM GINGINDLOVU TAXI RANK, TAKE RIGHT TO R102 PROCEED UNTIL SI NORTH COAST, N3 DURBAN, TURN LEFT REACH DURBAN CITY TAKE M4 RI KOLLING STREET, TURN LEFT, TAKE R102, TURN RIGHT TO FIRST AVENUE BEACHES N3, LEOPOLD STREET, TURN RIGHT WARWICK AVEUNUE, BEREI RETURN.	EACH TA , LOAD, ¹	KE LEFT, ALBERT STREET, PROCEED REACH R102 MNGENI ROAD, FAKE RIGHT ARGLE ROAD, READ ROAD, M17, M4 NORTH COAST
12.4	22071T21005B10048960 - GINGINDLOVU TO EMPANGENI		
	FROM GINGINDLOVU TAXI RANK, R102 TAKE LEFT R66, REACH T JUNCTION TAKE R102, TAKE RIGHT REACH EMPANGENI TAXI RANK OFF LOAD AND LO		
12.5	22071T2206Y410048962 - GINGINDLOVU TO MELMOTH		
	FROM GINGINDLOVU TAXI RANK, TAKE LEFT R102 AND TAKE LEFT R66, GC STREET, TAKE RIGHT TO VICTORIA STREET, GO STRAIGHT, REACH MELON RETURN ALONG THE SAME ROUTE.		
12.6	22071T21005H00048963 - GINGINDLOVU TO ESHOWE HOSPITAL		
	FROM GINGINDLOVU TAXI RANK, TAKE R102 TURN LEFT R66, PROCEED ST ROAD, TURN LEFT REACH ESHOWE HOSPITAL OFF LOAD AND LOAD PASS		
12.7	22071T22071T00048964 - GINGINDLOVU TO EMABHOKWENI		
	FROM GINGINDLOVU TAXI RANK, TAKE LEFT TO R102, PROCEED TO STOP INTO D1656, PROCEED TO EMABHOKWENI OFF LOAD AND LOAD THE PASS		
12.8	22071T22071T00048965 - GINGINDLOVU TO ENHLANGENYUKE		
	FROM GINGINDLOVU TAXI RANK, TURN LEFT INTO R102, REACH STOP STF PROCEED PASS INYEZANE RIVER MASUNDWINI PROCEED TURN LEFT TO ENHLANGENYUKE OFFLOAD, AND LOAD THE PASSENGERS DIRECT AND R	P240 PR	OCEED REACH D1553 PROCEED UNTIL YOU REACH D1552 TO
12.9	22071T22072Z00048966 - GINGINDLOVU TO OBANJENI		
	FROM GINGINDLOVU TAXI RANK TURN LEFT TO R102 PROCEED REACH ST RIGHT TO R102 PROCEED PASS INYEZANE RIVER PASS AMASUNDWINI PR OFFLOAD AND LOAD THE PASSENGERS DIRECT AND RETURN ALONG THE	OCEED I	REACH P240 PROCEED TURN LEFT REACH D1659 TO OBANJENI
12.10	21005H2206XI00048967 - GINGINDLOVU TO SALVESHE		
	FROM GINGINDLOVU TAXI RANK TURN RIGHT TO R102 PROCEED TURN RIGHT TO D134 TO SALVESHE OFF LOAD AND LOAD THE PASSENGERS DI		
12.11	21005H2206XI00048968 - GINGINDLOVU TO EMHLUBULWENI		
	FROM GINGINDLOVU TAXI RANK TURN RIGHT R102 PROCEED TO AMATIKL KWAMHLONGO STOP TURN LEFT REACH 0719 PROCEED REACH A2539 TO ALONG THE SAME ROUTE.		
12.12	21005H22071T00048969 - GINGINDLOVU TO DOKODWENI NQUTSHININGULU	JLE MBIZ	IBELWE
	FROM GINGINDLOVU TAXI RANK MAIN STREET TURN LEFT TO R102 REACH TOLL PLAZA OFF LOAD AND LOAD PASSENGERS DIRECT AND RETURN ALG		



12.13	2:1005H22071T00048970 - CONDITIONS 1. PASSENGERS MAY BE PICKED UP OR SET DOWN ONLY AT DESIGNATED TAXI RANKS OR TAXI STOPS, WHICH SHALL EXCLUDE BUS STOPS. 2. ON THE INBOUND TRIP TO DURBAN, NO PASSENGERS MAY BE PICKED UP EN ROUTE FROM ENTERING M4,UNTIL REACHING THE DURBAN STATION TAXI RANKS. 3. ON THE TRIP TO GINGINDLOVU, NO PASSENGERS MAY BE SET DOWN UNTIL REACHING GINGINDLOVU. 4. ENTRY OR RANKING ON PRIVATE PROPERTY IS NOT PERMITTED WITHOUT THE WRITTEN PERMISSION OF THE LANDLORD, A COPY OF WHICH MUST BE SUPPLIED TO THE BOARD. 5. WITHOUT HAVING ENTERED INTO AN AGREEMENT WITH OTHER OPERATORS ON A COMMON ROUTE, AS CONTEMPLATED BY SECTION 88(2) (B) OF ACT 22OF 2000, THE PICKING UP OR SETTING OF PASSENGERS ON SUCH ROUTE IS NOT PERMITTED. A COPY OF SUCH AGREEMENT MUST BE SUPPLIED TO THE BOARD. 6. AT RANKS, WHETHER ON- STREET OR OFF-STREET, ONLY THE TAXIS THAT CAN BE ACCOMMODATED IN THE DEMARCATED AREA MAY OCCUPY THE RANK, EXCESS VEHICLES MUST HOLD ELSEWHERE. 7. RANK PERMIT ISSUED BY THE RESPECTIVE MUNICIPAL AUTHORITIES MUST BE OBTAINED AND PRODUCED IN RESPECT OF LONG DISTANCE DESTINATIONS SUCH AS STANGER. DURBAN AND EMPANGENI.
12.14	21005H21005H00048958 - GINGINDLOVU TO ESHOWE FROM GINGINDLOVU TAXI RANK, TAKE LEFT R102, PROCEED TO R66 TAKE KANGELA STREET, BUSINESS CENTRE OSBORN ROAD, TURN LEFT, ESHOWE RAILWAY LINE AND TAKE LEFT REACH THE MAIN ROAD TO THE TAXI RANK OFF LOAD AND LOAD DIRECT AND RETURN ALONG THE SAME ROUTE.
12.15	2206YH2206Y410048959 - GINGINDLOVU TAXI RANK TO MTUNZINI FROM GINGINDLOVU TAXI RANK, TAKE LEFT R102, TAKE LEFT R66, REACH T JUNCTION, TURN RIGHT R102, TURN RIGHT REACH MTUNZINI TAXI RANK OFF LOAD AND LOAD THE PASSENGERS DIRECT AND RETURN ALONG THE SAME ROUTE.



LGKZNG12-2019-JUN

REGION: ALL

Application Number: APP0112429 1)

Applicant: MP SHANGE 3) ID NO. 5905075435086

Association: MIDLLOVO TAXI ASSOCIATION

Existing Licence Holder: NOT APPLICABLE 5)

ID NO. NOT APPLICABLE

Type of application: NEW OPERATING LICENCE

9) Vehicle Type: MINIBUS

Region: NINGIZMU 1 11)

Gazette Number: LGKZNG12-2019-JUN 2)

4) Applicant Address: Z337 KHONTO CLOSE UMLAZI TOWNSHIP KWA-ZULU NATAL

Existing Licence Holder Address: 6)

NOT APPLICABLE

Operating Licence Number: LGKZN1103000086 8)

10) 1 X 15 (SEATED) + 0 (STANDING)

2209WC2209WC00050589 - NHLAZUKA TO ISIPINGO

2209WC2209WC00050589 - NHLAZUKA TO ISIPINGO
THE STARTING POINT AT KWAMAKHONTO SUPERMARKET ON THE ROAD D1035 CONTINUE AND PASS THE ROAD L1116 ON THE LEFT HAND SIDE
PASS MBUTHISWENI CLINIC ON THE RIGHT HAND SIDE CONTINUE AND PASS M.P.C.C ROAD D1036 TURN LEFT WITH THIS ROAD PASS NGUBANE
STORE RETURN BACK TO D1035 CONTINUE UNTIL YOU REACH D2169 TURN RIGHT WITH THIS ROAD ON YOUR RIGHT HAND SIDE STRAIGHT TO L818
TURN RIGHT AND TURN ON THE RING BACK TO D1035 AND CONTINUE, PASS ST BURNAD MISSION ON THE HAND SIDE UNTIL YOU REACH THE ROAD
D1034 ON THE LEFT TURN ON THIS ROAD STRAIGHT TO NKUMANE HIGH SCHOOL AND RETURN BACK TO D1035 STRAIGHT TO T JUNCTION TURN ON
THE LEFT ROAD GOING TO RICHMOND TURN RIGHT TAKE THE ROAD D33 STRAIGHT TO T JUNCTION AGAIN. GO STRAIGHT WITLI YOU MEET D2169
AND TURN BACK TO THE T - JUNCTION TO ANOTHER T JUNCTION ON THE LEFT THERE IS ROAD GOING TO ROSEBANK AND RICHMOND TAKE RIGHT
STRAIGHT TO MID ILLOVO PASS ESMONT ROAD ON THE RIGHT HAND SIDE PASS THE CALTEX GARAGE ON THE RIGHT ON YOUR LEFT THERE IS MID
ILLOVO POLICE STATION OPPOSITE THERE IS A SPAR SUPERMARKET PASS THE RIVER (MSUNDUZI RIVER) GOING STRAIGHT THERE IS A ROAD ON
YOUR LEFT ESTON ROAD PASS D148 WHICH IS GOING STRAIGHT WITH ESTON ROAD UNTIL YOU REACH RICHMOND ROAD WHICH IS R624 (R56) TAKE
RIGHT WHICH IS R624 YOU WILL YOU WILL FIND TANBURG ROAD WHICH IS R603 AND D175 WHICH IS 0N YOUR LEFT AND PASS GUNTREE STORE
WHICH IS ON YOUR RIGHT IF YOU ARE GOING WITH KINGSBURG ROAD AND PASS EZIMWINI AT YOUR RIGHT HAND SIDE GO DOWN WITH
TANGSBURG ROAD YOU WILL FIND D545 WHICH IS GOING TO EMAKHOLWENI AND TURN RIGHT AT THE RING AND JOIN KINGSBURG ROAD AND
CONTINUE AND TAKE D2174 AND PASS EPITILA H.P. SCHOOL AND PASS D2914 WHICH IS AT YOUR RIGHT AND PASS L633 AT YOUR RIGHT AND ENTER
WE TAKE NEW LOADS AT UMBUMBULU COURT AND WE PASS UMBUMBULU POLICE STATION PASS SIBUSINGH RIGHS ROAD AND TAKE
LEFT M35 WHICH IS GOING TO ISIPINGO AND RETURN TO UMBUMBULU R603 AND PASS EFOLWENI POLICE STATION WHICH IS AT YOUR RIGHT AND PASS D994 WHICH IS AT YOUR RIGHT AND PASS JADWART STREET AND ENTER LEFT IN ALEXANDRA AVENUE ENTER LEFT



LGKZNG12-2019-JUN

REGION: ALL

Application Number: APP0112432 1)

Applicant: MP SHANGE 3) ID NO. 5905075435086

Association: MIDLLOVO TAXI ASSOCIATION

Existing Licence Holder: NOT APPLICABLE

ID NO. NOT APPLICABLE

Type of application: NEW OPERATING LICENCE

Vehicle Type: MINIBUS

Region: NINGIZMU 1

Gazette Number: LGKZNG12-2019-JUN 2)

4) Applicant Address: Z337 KHONTO CLOSE UMI AZI TOWNSHIP KWA-ZULU NATAL

6) **Existing Licence Holder Address:**

NOT APPLICABLE

Operating Licence Number: LGKZN1103000085 8)

10) 1 X 15 (SEATED) + 0 (STANDING)

2209WC2209WC00050590 - KWAMKHONTO TO ISIPINGO

2209WC2209WC00050599 - KWAMKHONTO TO ISIPINGO
STARTING POINT AT KWAMKHONTO SUPERMARKET AND TURN RIGHT TO UMKHOMAZI ROAD WHICH IS L674 AND TURN RIGHT TO L675 WHICH IS
GOING TO EMATSHOLWANE HIGH SCHOOL TURN BACK TO THE ROAD L674 CONTINUE AND PASS YISE HIGH SCHOOL IN THAT ROAD CONTINUE UNTIL
YOU REACH EMATSHOLWANE AND PASS KWAMPOFANA HIGH PRIMARY UNTIL YOU REACH D1066 TURN WITH IT ON THE RING BACK AND JOIN THE
ROAD D1143 TURN LEFT AND REACH THE ROAD D158 PASS IT AND CROSS ULLOVU RIVER GOING STRAIGHT AND CONTINUE YOU WILL FIND JABULA
SUPERMARKET ON YOUR LEFT TURN LEFT BEFORE YOU REACH THE T. JUNCTION TAKE ESTON ROAD AND PASS MID ILLOVO WHERE WE MEET.
PASS ESTMONT ROAD ON THE RIGHT HAND SIDE PASS CALTEX GARAGE ON THE RIGHT ON YOUR LEFT THERE IS MID ILLOVO POLICE STATION
OPPOSITE POLICE STATION THERE IS A SPAR SUPERMARKET PASS THE RIVER (MSUNDUZI RIVER) GOING STRAIGHT THERE IS ROAD ON YOUR LEFT
ESTON ROAD PASS D148 WHICH IS GOING STRAIGHT WITH ESTON ROAD UNTIL YOU REACH RICHMOND ROAD WHICH IS R624 (R56) TAKE RIGHT
WHICH IS R624 YOU WILL FIND TANGBURGH ROAD WHICH IS R603 AND PASS D175 WHICH IS ON YOUR LEFT AND PASS GUNTREE STORE WHICH IS
ON YOUR RIGHT IF YOU ARE GOING WITH KINGSBURG ROAD AND PASS EZIMWINI AT YOUR RIGHT SIDE GO DOWN WITH TANGSBURG ROAD YOU
WILL FIND D545 WHICH IS GOING TO EMAKHOLWENI AND TURN AT THE RING AND JOIN KINGSBURG ROAD AND CONTINUE AND TAKE D2174 AND
PASS EPITILA H. P. SCHOOL AND PASS D174 WHICH IS AT YOUR RIGHT AND PASS L633 AT YOUR RIGHT AND ENTER WE TAKE NEW LOADS AT
UMBUMBULU COURT AND WE PASS UMBUMBULU POLICE STATION PASS SIBUSISIWE HIGH SCHOOL AND PASS P740 AT YOUR RIGHT AND PASS D983
WHICH TURNS AT YOUR RIGHT AND PASS D994 WHICH IS AT YOUR RIGHT. WE LEAVE KINGSBURG R603 AND TAKE LEFT M35 WHICH I GOING TO UMBOMBULU COURT AND WE PASS UMBUMBULU POLICE STATION PASS SIBUSISIWE HIGH SCHOOL AND PASS P/40 AT YOUR HIGHT AND PASS D98: WHICH TURNS AT YOUR RIGHT AND PASS D994 WHICH IS AT YOUR RIGHT. WE LEAVE KINGSBURG R603 AND TAKE LEFT M35 WHICH I GOING TO ISIPINGO AND PASS EFOLWENI POLICE STATION WHICH IS AT YOUR LEFT AND PASS FOLWENI LOCATION AND PASS ENSIMBINI LOCATION WHICH IS AT YOUR RIGHT AND CROSS THE RIVER IZIMBOKODO AND PASS MALUKAZI AND PASS SHELL GARAGE WHICH IS AT YOUR LEFT AND ENTER LEFT M35 OLD MAIN ROAD M35 AND PASS BP GARAGE AND RAILWAY STATION IN JADWART STREET AND ENTER LEFT IN ALEXANDRA AVENUE ENTER WITH LEFT WHERE YOU WILL FIND AN APPROVED TAXI RANK AND RETURN.

2209WC2209WC00050589 - NHLAZUKA TO ISIPINGO

2209WC2209WC00050589 - NHLAZUKA TO ISIPINGO
THE STARTING POINT AT KWAMAKHONTO SUPERMARKET ON THE ROAD D1035 CONTINUE AND PASS THE ROAD L1116 ON THE LEFT HAND SIDE
PASS MBUTHISWENI CLINIC ON THE RIGHT HAND SIDE CONTINUE AND PASS M.P.C.C ROAD D1036 TURN LEFT WITH THIS ROAD PASS NGUBANE
STORE RETURN BACK TO D1035 CONTINUE UNTIL YOU REACH D2169 TURN RIGHT WITH THIS ROAD ON YOUR RIGHT HAND SIDE STRAIGHT TO L818
TURN RIGHT AND TURN ON THE RING BACK TO D1035 AND CONTINUE, PASS ST BURNAD MISSION ON THE HAND SIDE UNTIL YOU REACH THE ROAD
D1034 ON THE LEFT TURN ON THIS ROAD STRAIGHT TO NKUMANE HIGH SCHOOL AND RETURN BACK TO D1035 STRAIGHT TO T JUNCTION TURN ON
THE LEFT ROAD GOING TO RICHMOND TURN RIGHT TAKE THE ROAD D733 STRAIGHT TO T - JUNCTION AGAIN. GO STRAIGHT TUNTIL YOU MEET D2169
AND TURN BACK TO THE T - JUNCTION TO ANOTHER T JUNCTION ON THE LEFT THERE IS ROAD GOING TO ROSEBANK AND RICHMOND TAKE RIGHT
STRAIGHT TO MID ILLOVO PASS ESMONT ROAD ON THE RIGHT HAND SIDE PASS THE CALTEX GARAGE ON THE RIGHT ON YOUR LEFT THERE IS A BOAD ON
YOUR LEFT ESTON ROAD PASS D148 WHICH IS GOING STRAIGHT WITH ESTON ROAD UNTIL YOU REACH RICHMOND ROAD WHICH IS R624 (R56) TAKE
RIGHT WHICH IS R624 YOU WILL YOU WILL FIND TANBURG ROAD WHICH IS R603 AND D175 WHICH IS ON YOUR LEFT AND PASS GONT WITH KINGSBURG ROAD AND PASS ETIMMIN AT YOUR RIGHT HAND SIDE GO DOWN WITH HIGHT WHICH IS H024 YOU WILL YOU WILL FIND TANBURG ROAD WHICH IS H003 AND DT75 WHICH IS ON YOUR LEFT AND PASS GUNTHEE STORE
WHICH IS ON YOUR RIGHT IF YOU ARE GOING WITH KINGSBURG ROAD AND PASS EZIMWINI AT YOUR RIGHT HAND SIDE GO DOWN WITH
TANGSBURG ROAD YOU WILL FIND D545 WHICH IS GOING TO EMAKHOLWENI AND TURN RIGHT AT THE RING AND JOIN KINGSBURG ROAD AND
CONTINUE AND TAKE D2174 AND PASS EPITILA H.P. SCHOOL AND PASS D2174 WHICH IS AT YOUR RIGHT AND PASS L633 AT YOUR RIGHT AND ENTER
WE TAKE NEW LOADS AT UMBUMBULU COURT AND WE PASS UMBUMBULU POLICE STATION PASS SIBUSISWE HIGH SCHOOL AND PASS P740 AT YOUR RIGHT AND PASS D983 WHICH TURNS AT YOUR RIGHT AND PASS D994 WHICH IS AT YOUR RIGHT. WE LEAVE KINGSBURGH R603 AND TAKE LEFT M35 WHICH IS GOING TO ISIPINGO AND RETURN TO UMBUMBULU R603 AND PASS EFOLWENI POLICE STATION WHICH IS AT YOUR LEFT AND PASS FOLWENI POLICE STATION WHICH IS AT YOUR LEFT AND PASS FOLWENI LOCATION AND PASS ENSIMBINI LOCATION WHICH IS AT YOUR RIGHT AND CROSS THE RIVER IZIMKOKODO AND PASS MALUKAZI AND PASS SHELL GARAGE WHICH IS AT YOUR LEFT AND ENTER LEFT M35 OLD MAIN ROAD AND PASS BP GARAGE AND RAILWAY STATION IN JADWART STREET AND ENTER LEFT IN ALEXANDRA AVENUE ENTER LEFT.

2209WC2209WC00050594 - ISMONT TO ISIPINGO

APPROVED TAXI RANK FROM ISMONT TO ISIPINGO AND RETURN ON THE ROAD D410 FIND NGCONGO STORE ON THE RIGHT ONDINI PRIMARY SCHOOL ON YOUR LEFT ISMONT HIGH ON THE RIGHT CONTINUE TO KWAJABULA ON THE LEFT YOU TO MYALUZE STORE ON YOUR RIGHT YOU WILL FIND A T-JUNCTION FROM ISMONT THEN TURN LEFT INTO KWAJABULA STORE TO ANOTHER T-JUNCTION THERE IS ROSEBANK AND RICHMOND AND ESTON THEN TURN RIGHT TO ESTON ROAD PASS CALTEX GARAGE ON YOUR RIGHT YOU WILL FIND MID ILLOVO POLICE STATION OPPOSITE POLICE STATION THERE IS A SPAR SUPERMARKET PASS THE RIVER (MSUNDUZI RIVER) GOING STRAIGHT THERE IS A ROAD ON YOUR LEFT ESTON ROAD PASS THE RIVER (MSUNDUZI RIVER) GOING STRAIGHT THERE IS A ROAD ON YOUR LEFT ESTON ROAD PASS D148 WHICH IS GOING STRAIGHT WITH ESTON ROAD UNTILL YOU REACH RICHMOND ROAD WHICH IS R624 (R56) TAKE RIGHT WHICH IS R624 YOU WILL FIND TANGBURG ROAD WHICH IS R603 AND PASS D175 WHICH IS ON YOUR LEFT AND PASS GUNTREE STORE WHICH IS ON YOU RIGHT IF YOU GOING WITH KINGSBURG ROAD AND PASS EZIMWINI AT YOUR RIGHT HAND SIDE GO DOWN WITH TANGSBURG ROAD YOU WILL FIND D545 WHICH IS GOING TO EMAKHOLWENI AND TURN AT THE RING AND JOIN KINGSBURG ROAD AND CONTINUE AND TAKE D2174 AND PASS EPITILA H.P SCHOOL AND PASS D2174 WHICH IS AT YOUR RIGHT AND PASS L633 AT YOUR RIGHT AND ENTER WE TAKE NEW LOAS AT UMBUMBULU COURT AND WE PASS UMBUMBULU POLICE STATION PASS SIBUSISIWE HIGH SCHOOL AND PASS P740 AT YOUR RIGHT AND PASS D983 WHICH TURN S AT YOUR RIGHT AND PASS D994 WHICH IS AT YOUR RIGHT. WE LEAVE KINGSBURGH R603 AND TAKE M35 WHICH IS GOING TO ISIPINGO AND RETURN TO UBUMBULU R603 AND PASS EFOLWENI POLICE STATION WHICH IS AT YOUR LEFT AND PASS MALUKAZI AND PASS SHELL GARAGE WHICH IS AT YOUR LEFT AND PASS MALUKAZI AND PASS SHELL GARAGE WHICH IS AT YOUR LEFT AND PASS MALUKAZI AND PASS SHELL GARAGE WHICH IS AT YOUR LEFT AND ENTER M35 WHICH IS AT YOUR RIGHT. WE LEAVE KINGSBURGH R603 AND TAKE M35 WHICH IS AT YOUR RIGHT FOR THE TAMB PASS SHELL GARAGE WHICH IS AT YOUR LEFT AND ENTER M35 WHICH LEADS TO ISIPINGO RAIL OLD MAIN ROAD AND PASS KWAMAKHUT APPROVED TAXI RANK AND RETURN BACK



LGKZNG12-2019-JUN

REGION: ALL

Application Number: APP0112442 1)

Applicant: SB NYEMBE 3) ID NO. 4304205429089

Association: KWAMNYANDU TAXI OWNERS ASSOCIATION

Existing Licence Holder: SK SHONGWE ID NO. 7102065300086 5)

Type of application: NORMAL TRANSFER

Gazette Number: LGKZNG12-2019-JUN 2)

4) Applicant Address: 105 MAFUNZE STREET LOT 1443 BB SECTION UMLAZI T/SHIP KWA-ZULU NATAL

Existing Licence Holder Address: 6)

Z 532 UMLAZI T/SHIP P O UMLAZI **DURBAN** KWA-ZULU NATAL

4008

Operating Licence Number: LGKZN1203001318 8)

1 X 15 (SEATED) + 0 (STANDING) 10)

Vehicle Type: MINIBUS 9) Region: NINGIZMU 2 11)

7)

12.1 2206QB21004R00049767 - UMLAZI SECTION Z TO DURBAN METRO

FROM Z RANK JOIN ROAD 2403 TO PHASE 4.5.6.7.8, LEFT INTO ROAD 2456 INTO ROAD 2474 AND RETURN ALONG ROAD 2456, RIGHT INTO ROAD 2403, RIGHT INTO 107159, RIGHT INTO SOUTH SPINAL ROAD, TURN INTO (MR60), UMBUMBULU ROAD TO Y SECTION PHILANI AREA AND RETURN, TURN LEFT INTO MR60, RIGHT INTO ROAD 2103 U SECTION, TURN LEFT INTO ROAD 2108, RIGHT INTO MAYIBUYE DRIVE, TURN LEFT INTO GUM TREE CRESCENT, JOIN MAYIBUYE DRIVE AND PROCEED AS PER ROUTE 5.

12.2 2206QB21004B00049768 - UMI AZI SECTION Z TO DUBBAN METRO

> FROM Z RANK JOIN MKHIWANE STREET, LEFT INTO MAYIBUYE DRIVE, TURN RIGHT INTO ROAD 1603, TURN RIGHT INTO UMDLEBE ROAD, RIGHT INTO BANANA ROAD, LEFT JOIN UMDLEBE ROAD, RIGHT INTO ROAD 1603 INTO ROAD 1703, 1702, UNIT 17, TURN RIGHT, JOIN MANGOSUTHU HIGHWAY AND PROCEED AS PER ROUTE 5.

12.3 2206QB21004R00049765 - UMLAZI SECTION Z TO DURBAN METRO

2200dB21004H009 OMLAZI SECTION Z TO DOHBAN METRO FROM Z RANK, JOIN SPINAL ROAD, TURN RIGHT INTO SIMELNANE ROAD, TURN RIGHT INTO DINIZULU GROVE, TURN RIGHT INTO BHUBESI PLACE AA, TURN RIGHT INTO NGWENYA GROVE, TURN RIGHT INTO BOYI SIMELANE AVENUE, LEFT INTO MUGABE ROAD, LEFT INTO SOUTH SPINAL ROAD AND PROCEED AS PER ROUTE 5

12.4 2206QB21004R00049766 - UMLAZI SECTION Z TO DURBAN METRO

> FROM Z RANK, JOIN SOUTH SPINAL ROAD, TURN RIGHT INTO CHICAGO CRESCENT AA AND RETURN RIGHT INTO SOUTH SPINAL ROAD TO CC SECTION, SOUTH SPINAL ROAD, TURN INTO BHAMBATHA STREET, TURN INTO SHAKA CIRCLE (BB). TURN RIGHT INTO BHAMBATHA STREET, TURN LEFT INTO JEQE LN, TURN RIGHT INTO MAFUKUZELA STREET, TURN LEFT INTO MSQHOBOZA CRESCENT, TURN LEFT INTO MNYANDU ROAD, TURN RIGHT INTO NANDI ROAD, LEFT INTO MAFUKUZELA STREET, RIGHT INTO JEQE LN, LEFT INTO SOUTH SPINAL ROAD AND PROCEED AND PROCEED AS PER ROUTE 5.

12.5 2206QB21004R00049769 - UMLAZI SECTION Z TO DURBAN METRO

5.1. FROM Z RANK, JOIN SOUTH SPINAL ROAD, LEFT INTO ROAD 2631 INTO KING SENZANGAKHONA CLOSE AND RETURN RIGHT INTO SOUTH SPINAL ROAD, TURN RIGHT INTO ROAD 2403, INTO MAYIBUYE STREET, TURN LEFT INTO PHAMBILI ROAD, P SECTION, TURN RIGHT INTO MAYIBUYE DRIVE, TURN LEFT INTO ROAD 421 AND JOIN MANGOSUTHU HIGHWAY, V ROBOT, PASS EZIMBUZINI, PASS MSHIYENI HOSPITAL, PASS REUNION, JOIN M30, JOIN M4 FREEWAY TO DURBAN INTO WEST STREET TO POINT ROAD, TURN LEFT INTO FIELD STREET, TURN LEFT INTO PINE STREET, ALONG KINGSGATE TO MARKET, TO RANK 101/50 AND RETURN ALONG THE SAME ROUTE IN REVERSE.

5.2. FROM Z RANK JOIN MKHIWANE STREET, LEFT INTOMAYIBUYE DRIVE, TURN RIGHT INTO ROAD 1603, INTOEPHRAIM MDALA INTO MAPHUMULO ROAD, RIGHT INTOMANGOSUTHU HIGHWAY TO SOUTH COAST ROAD PASS WEMA, MOBENI, CLAIRWOOD, LEFT INTO EDWIN SWALES VCDRIVE RIGHT INTO SARNIA ROAD, INTO UMBILO ROAD, RIGHTINTO BEREA ROAD, LEFT INTO WARWICK AVENUE, RIGHT INTO ALICE STREET, RIGHT INTO MARKET ROAD AND PROCEED TO MARKET RANK 101/50, AND RETURN.

5.3. FROM MANGOSUTHU HIGHWAY, RIGHT INTO ROAD NO.12 AND PROCEED TURNING LEFT INTO EZIMBUZINI TAXI RANK OR PROCEED JOINING OLD SOUTH COAST ROAD, RIGHT INTO SOUTH COAST ROAD, PROCEED TO JOIN M4 INKOSI ALBERTLUTHULI FREEWAY AND PROCEED TO RANK 101/50.

5.4. FROM MANGOSUTHU HIGHWAY TURN LEFT INTO OFF RAMP "TO MSHIYENI HOSPITAL AND TURNING LEFT INTO AN ONRAMP TO MANGOSUTHU HIGHWAY INTO SOUTH COAST ROAD AND PROCEED TO THE M4 (INKOSI ALBERT LUTHULI FREEWAY). LEFT INTO MOORE ROAD OFF RAMP INTO WARWICK AVENUE, RIGHT INTO ALICE STREET, RIGHT INTO MARKET ROAD AND PROCEED TO RANK 101/50 ON MARKET ROAD.

5.5. FROM M4 RIGHT INTO WEST STREET INTO POINT ROAD, RIGHT "INTO BAY TERRACE, RIGHT INTO STANGER STREET, LEFT INTO ORDNANCE ROAD, INTO LEOPARD STREET, INTO WARWICK AVENUE, RIGHT INTO ALICE STREET, RIGHT INTO MARKET ROAD AND PROCEED TO RANK 101/50 ON MARKET ROAD AND RETURN SUBSTANTIALLY ALONG THE SAME ROUTE IN REVERSE.

5.6. FROM M4 LEFT INTO MOORE ROAD OFF RAMP INTO WARWICK "AVENUE, RIGHT INTO ALICE STREET, RIGHT INTO GREYSTREET, RIGHT INTO QUEEN STREET AND PROCEED TO RANK ON QUEEN OUTSIDE THE CATHEDRAL, RANK 101 AND RETURN SUBSTANTIALLY ALONG THE SAME ROUTE IN REVERSE



LGKZNG12-2019-JUN

REGION: ALL

Application Number: APP0112445 1)

Applicant: S NUNDKUMAR 3) ID NO. 8105015200081
Association: NOT AVAILABLE

Gazette Number: LGKZNG12-2019-JUN 2) 4)

Applicant Address: 98 SAGEGROVE PL STANMORE **PHOENIX**

Existing Licence Holder Address: NOT APPLICABLE 6)

Existing Licence Holder: NOT APPLICABLE **ID NO.** NOT APPLICABLE

5)

11)

Type of application: NEW OPERATING LICENCE

Vehicle Type: OTHER

Region: UMGUNGUNDLOVU

Operating Licence Number: 1285202 8)

1 X 6 (SEATED) + 0 (STANDING) 10)

KZPRERC2787475 - CHARTER SERVICE

A FROM GATEWAY SHOPPING MALL RANK 152 TO POINTS WITHIN A RADUIS OF 50 FIFTY KILOMETRES THEREFROM AND RETURN TO GATEWAY SHOPPING MALL RANK 152

B CASUAL TRIPS- FROM GATEWAY MALL RANK 152 TO POINTS WITHIN REPLUBLIC OF SOUTH AFRICA AND RETURN TO GATEWAY MALL RANK 152.



LGKZNG12-2019-JUN

REGION: ALL

Application Number: APP0112451 1)

Applicant: TD SINANIN 3) ID NO. 4607190486082

Association: NORTHERN SUBURBS TAXI ASSOCIATION

Existing Licence Holder: NOT APPLICABLE 5)

ID NO. NOT APPLICABLE

Type of application: NEW OPERATING LICENCE 7)

Vehicle Type: MINIBUS 9)

Region: UMGUNGUNDLOVU 11)

Gazette Number: LGKZNG12-2019-JUN 2)

Applicant Address: 4) 67 CORA ROAD NORTHDALF **PIETERMARITZBURG** KWA-ZULU NATAL

Existing Licence Holder Address: 6) NOT APPLICABLE

Operating Licence Number: LGKZN0403001726 8)

1 X 15 (SEATED) + 0 (STANDING) 10)

12.1 22068T22068T00053106 - NORTHDALE N0.4 - OLYMPIA WAY TO FREEDOM SQUARE TERMINAL

INBOUND FROM: REGINA/RESERVOIR- NORTHDALE PRIMARY SCHOOL (KPR0017) TO FREEDOM SQUARE TERMINAL NO2-OFF CHURCH (KPC0001).

FROM REGINA, OLYMPIA, DECCAN, BALHAMBRA, NAIDOO, CHOTA MOTALA (OLD GREYTOWN), BHAMBATHA (GREYTOWN), CHURCH.

OUTBOUND FROM: FREEDOM SQUARE TERMINAL NO2 -OFF CHURCH (KPC0001) TO REGINA/RESERVOIR - NORTHDALE PRIMARY SCHOOL

FROM OLD MARKET, LANGALIBALELE (LONGMARKET), MURPHY, CHURCH, BHAMBATHA (GREYTOWN), CHOTA MOTALA (OLD GREYTOWN), NAIDOO, BALHAMBRA, DECCAN, OLYMPIA, REGINA, RESERVOIR, RETURN REGINA.

ALTERNATIVE BOUTING

OUTBOUND

A CHURCH, NEW GREYTOWN, OLD GREYTOWN.

RESTRICTIONS ONLY OFF-LOADING OF PASSENGERS PERMITTED ALONG GREYTOWN ROAD FROM MANCHESTER ROAD TO OLD GREYTOWN ROAD, AND IN OHRTMAN ROAD FROM MANNING AVENUE TO ECHO ROAD. ALONG THIS SECTION OF THE ROUTE, THE LOADING OF PASSENGERS IS NOT PERMITTED.

SECONDARY ROUTES:

ALLANDALE : KHAN – OLD GREYTOWN BAIJOO : ALLANDALE – NAIDOO BOSHOP: CHURCH LOOP

CORA: DECCAN_LORNELIA

DAPHINE

DECCAN: JUDITH – OLYMPIA DRESDA: MARION OLYMPIA EAST: CHURCH_LOOP

EAST : LONGMARKET _ CHURCH FAILSWORTH

FAILSWORTH
JUDITH
KHAN: LONGMARKET _ CHURCH
OLD GREYTOWN: MANCHESTER –NEW GREYTOWN
MANNING: EAST - ORTHMANN

LONGMARKET : MURPHY – EAST LORNELIA MAINING: EAST ORTHMANN

MARTHA : MINERVA – MINERVA

MYSORE : OLD GREYTOWN TULSHI NAIDOO : KHAN – OLD GREYTOWN

NERINA OLD GREYTOWN: KHAN - BALHAMBRA

OLD GREYTOWN: MANCHESTER - NEW GREYTOWN REGINA: RESEVIOR - KNOLL

TULSHI



LGKZNG12-2019-JUN

REGION: ALL

Application Number: APP0112457 1)

3) Applicant: S NENE ID NO. 9410125639080 Association: NOT AVAILABLE

Existing Licence Holder: NOT APPLICABLE **ID NO.** NOT APPLICABLE 5)

Type of application: NEW OPERATING LICENCE 7)

Vehicle Type: OTHER

12.1

11) Region: UMGUNGUNDLOVU

Gazette Number: LGKZNG12-2019-JUN 2) 4)

Applicant Address: EMBALANE AREA MUDEN 3251

6) **Existing Licence Holder Address:** NOT APPLICABLE

Operating Licence Number: NOTAVAILABLE 8)

1 X 15 (SEATED) + 0 (STANDING) 10)

KZPRERC2787573 - SCHOLARS AND THEIR PERSONAL EFFECTS:

SHAYIZANDLA TERMINAL TO CRANHAM PRIMARY SCHOOL

THE SCHOLARS ARE BEING PICKED UP IN ONE CENTRE POINT SHAYIZANDLA TERMINAL TURN RIGHT INTO D222 STRAIGHT FOR 77 KILOMETERS
TURN LEFT INTO CRANHAM PRIMARY SCHOOL. DROP OFF AND WAIT UP UNTIL SCHOOL IS DISMISSED AND PICK UP, BACK TO SHAYIZANDLA AREA ON THE SAME ROUTE.



LGKZNG12-2019-JUN

REGION: ALL

Application Number: APP0112460 1)

3) Applicant: J BOWERS ID NO. 5104225585087

Association: MADADENI TAXI OWNERS ASSOCIATION

Existing Licence Holder: NOT APPLICABLE 5)

Type of application: NEW OPERATING LICENCE

Vehicle Type: MINIBUS 9) Region: AMAJUBA

11)

ID NO. NOT APPLICABLE

8)

4)

6)

Operating Licence Number: LGKZN0103000450

Existing Licence Holder Address:

Gazette Number: LGKZNG12-2019-JUN

1 X 14 (SEATED) + 0 (STANDING) 10)

Applicant Address: P O BOX14258

NOT APPLICABLE

MADADENI KWAZULU-NATAL

2951

12.1

2202BR2202BQ00057614 - MADADENI (KWABESTER) TO NEWCASTLE
FROM KWABESTER (TURN OFF TO ISCOR), VIA HOSTEL, VIA EGESINI, RIGHT AT ROAD INTERSECTION, RIGHT AT ZENZELE T-JUNCTION (BETWEEN 4
AND 5), VIA WALL TO WALL SHOP, VIA SURGERY, VIA EZINCWADINI, VIA MAZIBUYE TESTING STATION, LEFT OF RIGHT VIA AMAJUBA COLLEGE, VIA
MAGISTRATES OFFICE, VIA POLICE STATION, TURN RIGHT AT INGAGANE INTERSECTION AND ROBOT. AT KEYWAY MOORS PROCEED STRAIGHT VIA
RAILWAY STATION, VIA KARBOCHEM, TURN LEFT OR ENTER N11 ROAD, TURN RIGHT AT ALLEN STREET, VIA ARBOR PARK, POLICE
STATION/NEWCASTLE HIGH SCHOOL, TURN LEFT AT KIRKLAND STREET, TURN RIGHT AT VOORTREKKER STREET PROCEED ACROSS TERMINUS
STREET ENTER APPROVED NEWCASTLE TAXI RANK. RETURN WITH SAME ROUTE TO MADADENI TOWNSHIP OR FROM BESTER STOP T-DISJUNCTION
(ISCOR PTY LTD), TURN OFF. TURN LEFT AT EMATSHENI AMHLOPHE PROCEED STRAIGHT VIA OLD KZT DEPOT, VIA WORLD OF PRAISE CHURCH,
TURN RIGHT AT T-JUNCTION, TURN LEFT AT ROBOT BEER WHOLESALE, ENTER ROAD BETWEEN SECTION 2 EAST AND SECTION 5 WEST, TURN
RIGHT PROCEED ON ROAD, VIA SECTION 5, AMAJUBA COLLEGE, MAGISTRATES OFFICE AND POLICE STATION PROCEED TO INGAGANE T-JUNCTION,
TURN RIGHT TO INGAGANE INTERSECTION. AT KEWWAY MOTORS (MATUKUSA) ROBOT PROCEED STRAIGHT VIA RAILWAY STATION KARBOCHEM,
TURN LEFT ENTER ROAD 11 AND TURN RIGHT INTO ALLEN STREET TO NEWCASTLE. VIA ARBOR PARK TOWN HOUSES, PROCEED ON ALLEN STREET
ENTER NEWCASTLE, TURN LEFT AT KIRKLAND STREET, TURN RIGHT AT VOORTREKKER STREET PROCEED ACROSS TERMINUS STREET ENTER
APPROVED NEWCASTLE TAXI RANK. RETURN WITH SAME ROUTE TO MADADENI TOWNSHIP.

12.2

2202BR2100F500057617 - MADADENI (KWANYEMBE) TO NEWCASTLE
FROM N SECTION TAXI RANK KWANYEMBE, TURN RIGHT ENTER P SECTION ENTER ROAD FROM P1 STOP, VIA POST BOX, TURN LEFT AT STAFFORD
CLINIC OR RIGHT. TURN RIGHT ENTER M SECTION. TURN RIGHT AT ROAD INTERSECTION VIA DEDANGIFUNDE HIGH SCHOOL, TURN LEFT
MUZIKAYISE JUNIOR PRIMARY, TURN RIGHT ENTER L SECTION STRAIGHT TURN LEFT ON ROAD BETWEEN SECTION 7 AND SECTION 6 TO MADADENI
BREWERY VIA VIRGINIA SUPERMARKET, VIA MADADENI LIGHT INDUSTRIES, VIA BINDA HARDWARE MOYOMUHLE TAXI RANK AND COMMUNITY
CENTRE. AT ROBOT TURN RIGHT ENTER MAIN ROAD P483 FROM NEWCASTLE TO OSIZWENI, BUFFALO FLATS AND UTRECHT TO NEWCASTLE AT
INGAGANE ROBOT CROSS-OVER INGAGANE RIVER TURN LEFT AT KEYWAY MOTORS ROBOT INTO ASIPHEPHE ROAD ENTER ALBERT WESSELS
ROAD. VIA LIGHT AND TEXTILE INDUSTRIES EMABHODINI TO NEWCASTLE VIA PROTECTION SERVICE TURN RIGHT ALLEN STREET PROCEED TURN
LEFT AT KIRKLAND STREET, TURN RIGHT AT VOORTREKKER STREET PROCEED ACROSS TERMINUS STREET, ENTER APPROVED NEWCASTLE TAXI
RANK. RETURN WITH SAME ROUTE TO MADADADENI TOWNSHIP.

12.3

2202BR2100F500057618 - MADADENI TO NEWCASTLE
FROM R-SECTION TAXI RANK R826 HOUSE RIGHT, ENTER ROAD BETWEEN R-SECTION AND SECTION 6, TURN LEFT RASTA PAZZA SHOP, STRAIGHT,
VIA ZENZELE SHOPPING COMPLEX, VIA MADADENI HOSPITAL, TURN RIGHT AT INTERSECTION, VIA CRIPPLE CENTRE AND VIA CIRCUIT OFFICE, VIA
AMAJUBA TECHNOLOGY CENTRE, TURN LEFT ENTER SECTION 2, VIA AMAJUBA COLLEGE, VIA MAGISTRATES OFFICES AND MADADENI POLICE
SERVICE, TURN LEFT AT INGAGANE INTERSECTION ROBOT ROAD 483, VIA MATUKUSA NEW SETTLEMENT, AT AMATUKUSA ROBOT, TURN RIGHT INTO

ASIPHEPHE ROAD, PROCEED STRAIGHT ENTER ALBERT WESSELS ROAD, VIA EMABHODINI TEXTILE AND LIGHT INDUSTRIES ALTERNATIVE ROUTE

ALTERNATIVE ROUTE
FROM EGESINI SECTION 7 R VIA KHULAKAHLE CRÈCHE, VIA MCEBOWOLWAZI PRIMARY SCHOOL, TURN RIGHT AT MCEBOWOLWAZI PRIMARY
SCHOOL, TURN LEFT AT L POST OFFICE BOX, TURN LEFT AT HOUSE L597, TURN RIGHT AT MAZULU HIGH SCHOOL, TURN LEFT AT ZENZELE
SUPERMARKET, VIA MADADENI HOSPITAL, TURN RIGHT AT ROAD INTERSECTION, VIA CRIPPLE CENTRE, VIA EDUCATION CIRCUIT OFFICE, VIA
AMAJUBA TECHNOLOGY, TURN LEFT, ENTER SECTION 2 ROAD, VIA AMAJUBA COLLEGE, VIA MAGISTRATES OFFICE AND SAPS STATION, PROCEED
STRAIGHT, VIA IKHWEZI STATION, TURN RIGHT AT ASIPHEPHE ROAD, ENTER ALBERT WESSELS ROAD, VIA AMABHODINI PROCEED STRAIGHT, VIA
PROTECTION SERVICES, TURN RIGHT, ENTER ALLEN STREET, PROCEED STRAIGHT, TURN LEFT AT KIRKLAND STREET, TURN RIGHT AT
VOORTREKKER STREET, PROCEED ACROSS TERMINAL STREET, ENTER NEWCASTLE APPROVED TAXI RANK AND RETURN WITH SAME ROUTE TO
MADADENI SECTION.

12.4

MADADENI SECTION.

2202BR2100F500057619 - MADADENI (LISTER FARM) TO NEWCASTLE
LISTER FARM/SIZANANI SCHOOL GRAVEL ROAD, VIA SIZAMOKUHLE PRIMARY, VIA FAMILY PACK STORE, TURN RIGHT STRAIGHT, ACROSS THE
THEKU RIVER/BUTHELEZI SHOP 1087, VIA HLONIPHANI REST ON THE RIGHT, ENTER P 1 SECTION (MTN ARIAL) BUHLEBOMSHADO SHOP, TURN LEFT
AT MKHULUKHULU STORE, TURN RIGHT AT KUSAKUSA/SOMETHING XM SECTION, VIA EYAKHO COMPLEX GO STRAIGHT VIA EKUPHAKAMENI STORE,
TURN LEFT AT LOKOTHWAYO BRICK BLOCKS, TURN RIGHT AT EKHAMDUZE LIQUOR STORE L SECTION, VIA MADODA BUTCHERY AND CAFÉ
ENTERPRISE, TURN RIGHT AT MADADENI BREWERY VIA VIRGINIA SUPERMARKET, VIA MADADENI LIGHT TEXTILE INDUSTRIES, VIA BINDA BUILDING
MATERIAL SUPPLY STORE, STRAIGHT MOYOMUHLE TAXI RANK VIA COMMUNITY CENTRE. AT ROBOT TURN RIGHT ENTER MAIN ROAD FROM
NEWCASTLE TO OSIZWENI UTRECHT- STRAIGHT ACROSS INGAGANE RIVER ROBOT TO THE NEXT ROBOT VIA KEYWAY MOTORS, RETURN RIGHT TO
ALBERT WESSELS DRIVE OR STRAIGHT, VIA RAILWAY STATION KARBOCHEM OFF-RAMP, TURN LEFT ENTER N11 ABOUT 1 KILOMETER DRIVE TURN
RIGHT INTO ALLEN STREET, VIA ARBOR PARK STRAIGHT INTO TOWN (ALLEN STREET) TURN LEFT AT KIRKLAND STREET, TURN RIGHT AND DRIVE
ACROSS STREET ENTER APPROVED NEWCASTLE TAXI RANK.

2100F52207J510057625 - NEWCASTLE (MADADENI 6) TO VRYHEID 12.5

2100-522073510057629 - NEWCASTLE (MADADENI 6) TO VRYHEID FROM NEWCASTLE TAXI RANK IN NEWCASTLE PROCEED STRAIGHT ROOM NEWCASTLE TAXI RANK AND FROM MADADENI SECTION 6 TO VRYHEID FROM NEWCASTLE TAXI RANK IN NEWCASTLE PROCEED STRAIGHT ACROSS TERMINUS STREET, INTO VOORTREKKER STREET, TURN LEFT AT KIRKLAND STREET, TURN RIGHT AT ALLAN STREET (MAIN STREET) PROCEED STRAIGHT VIA ARBOR PARK SUBURBS, TURN LEFT ENTER N11 ROAD PROCEED STRAIGHT, TURN RIGHT INTO P483 PROCEED STRAIGHT TURN LEFT AT CAVERN ROBOT, TURN LEFT AT ROBOT, ENTER P483 ROAD, VIA OSIZWENI TO UTRECHT, TURN RIGHT AT UTRECHT ROAD INTERSECTION ENTER R34 ROAD PROCEED.

2100F52202EN10057626 - NEWCASTLE TO ESTCOURT

FROM NEWCASTLE APPROVED TAXI RANK, TURN RIGHT AT VOORTREKKER, TURN LEFT TO KIRKLAND STREET, TURN RIGHT ENTER ALLEN STREET, TURN RIGHT TO N11, TURN LEFT TO HELPMEKKAR, TURN TO PETERS ROAD, TURN RIGHT TO COLENSE ROAD, TURN LEFT TO R103, ENTER ALEXANDRA ROAD, TURN RIGHT TO HARDING STREET ENTER APPROVED ESTCOURT TAXI RANK. RETURN WITH THE SAME ROUTE TO NEWCASTLE

12.7

2100F52100BF10057627 - NEWCASTLE TO LADYSMITH. FROM NEWCASTLE APPROVED TAXI RANK PROCEED ACROSS TERMINUS STREET ENTER VOORTREKKER STREET TURN LEFT AT KIRKLAND STREET, TURN RIGHT ENTER ALLEN STREET, TURN RIGHT TO N11 JOIN CRAWCHAW STREET, TURN LEFT ENTER LADYSMITH APPROVED TAXI RANK RETURN WITH THE SAME ROUTE TO NEWCASTLE.

2100F522068T10057628 - NEWCASTLE TO PITERMARITZBURG 12.8

2100F3220611005/626 - NEWCASTLE TO PITEMINARITZBURG.
FROM NEWCASTLE APPROVED TAXI RANK PROCEED ACROSS TERMINUS STREET, ENTER VOORTREKKER STREET, TURN LEFT TO KIRKLAND
STREET, TURN RIGHT ENTER ALLEN STREET, TURN LEFT TO N11, TURN LEFT TO HELPMEKKAR ROAD, TURN RIGHT TO PETERS ROAD THROUGH
INDUSTRIAL, TURN RIGHT TO COLENSO ROAD, TURN RIGHT TON3, TURN LEFT TO CHURCH STREET, TURN LEFT TO EAST STREET ENTER
PIETERMARITZBURG APPROVED TAXI RANK. RETURN WITH THE SAME ROUTE TO NEWCASTLE.

12.13



GAZETTE

LGKZNG12-2019-JUN

REGION: ALL

2100F52206LS10057629 - NEWCASTLE TO DURBAN 12.9

FROM NEWCASTLE APPROVED TAXI RANK, PROCEED ACROSS TERMINUS STREET, TURN RIGHT AT VOORTREKKER STREET, TURN LEFT INTO KIRKLAND STREET, TURN RIGHT ENTER ALLEN STREET PROCEED STRAIGHT, TURN RIGHT TO N11, TURN LEFT TO HELPMEKKAR, TURN RIGHT TO PETERS ROAD, TURN RIGHT TO COLENSO ROAD, TURN LEFT TO RIGHT TO MIGHT TO ALBERT ROAD, TURN RIGHT TO MNGENI ROAD ENTER APPROVED DURBAN TAXI RANK CORNER OF UMNGENI ROAD AND OSBORN ROAD. RETURN WITH THE SAME ROUTE TO NEWCASTLE

12.10 2202BR2202BR00057631 - MADADENI TO ALL SECTIONS

FROM MADADENI SHOPPITE SHOPPING CENTRE TO ALL SECTIONS WITHIN MADADENI TOWNSHIP. PICK AND DROP TO AND FROM AND TURN TO MADADENI SHOPPING CENTRE.

12.11

2202BQ2100F500057632 - NEWCASTLE TAXI RANK TO NEWCASTLE TOWNLANDS
FROM TAXI RANK INTO TERMINUS STREET TURN LEFT AT VOORTREKKER STREET TURN LEFT INTO KIRKLAND STREET, TURN LEFT INTO ALLEN
STREET, PROCEED STRAIGHT TURN RIGHT AT DRAKENSBURG DRIVE PROCEED STRAIGHT, VIA MONTE VISTA, TURN LEFT INTO AQUAMARINE DRIVE,
TURN RIGHT INTO AMETHYST ROAD PROCEED STRAIGHT TURN RIGHT AT DRAKENSBURG DRIVE, TURN LEFT INTO VICTORIA ROAD PROCEED
STRAIGHT VIA AMAJUBA LODGE, CHECKERS SHOPPING CENTRE, TURN RIGHT AT ROBOT INTO ALLEN STREET PICK AND DROP TO AND FROM.
RETURN WITH SAME ROUTE TO NEWCASTLE TAXI RANK.

2100F522076I10057639 - NEWCASTLE TO NONGOMA MADADENI TO SECTION 6 IN NEWCASTLE TO NONGOMA

FROM MADADENI SECTION 6 PROCEED STRAIGHT TO CAVAN FARM ROBOT, TURN LEFT ROAD INTERSECTION ENTER P483 ROAD, VIA OSIZWENI TO UTRECHT. TURN RIGHT AT UTRECHT ROAD INTERSECTION ENTER R34 ROAD PROCEED STRAIGHT VIA NHLAZADELO SCHOOL. TURN LEFT AT BLOOD IN HECHT, TUMN MIGHT AT UTHECHT MOAD INTERSECTION ENTER M34 HOAD PHOCEED STRAIGHT VIA NHLAZADELO SCHOOL, TURN LEFT AT BLOOD RIVER ENTER R33 AND R34 TO VRYHEID PROCEED STRAIGHT AT CROSS ROADS BEFORE REACHING VRYHEID ON REACHING R34 ROAD PROCEED STRAIGHT VIA BHEKUZULU TOWNSHIP ENTER R69 ROAD LOUWSBURG, PROCEED STRAIGHT VIA DRIEFONTEIN, VIA CORONATION, TURN RIGHT ENTER R618 ROAD VIA NGOME FOREST, VIA BENEDICT HOSPITAL TO NONGOMA TOWN PROCEED STRAIGHT ENTER NONGOMA TAXI RANK, RETURN SAME ROUTE TO MADADENI SECTION 6 AND NEWCASTLE.

2100F521005B10057640 - NEWCASTLE TO EMPANGENI FROM MADADENI SECTION 6 AND NEWCASTI E TAXI BANK, FROM NEWCASTI E TAXI BANK PROCEED ACROSS TERMINI IS STREET INTO IFHOM MADADENI SECTION 6 AND NEWCASTLE TAXI HANK. FHOM NEWCASTLE TAXI HANK PHOCEED ACHOSS TERMINUS STREET INTO VOORTREKKER STREET, TURN LEFT AT KIRKLAND STREET, TURN RIGHT AT LIEN STREET PROCEED STRAIGHT VIA ARBOR PARK SUBURB, TURN LEFT INTO N11 ROAD PROCEED STRAIGHT TURN RIGHT TO P483 ROAD VIA BLAAUBOSCH OSIZWENI TO UTRECHT, TURN RIGHT AT UTRECHT ROAD INTERSECTION ENTER R34 ROAD PROCEED STRAIGHT TURN LEFT AT BLOODRIVER ENTER R33 ROAD AND R34 PROCEED STRAIGHT VIA STILWATER BP GARAGE ON ROAD TO VRYHEID, TURN RIGHT AT CROSS ROADS BEFORE ENTERING VRYHEID PROCEED ON R34 ROAD VIA VRYHEID PROCEED STRAIGHT VIA MELMOTH, TURN LEFT AT ENKWALINI NDUNDULU AREA PROCEED STRAIGHT ON R34 ENTER EMPANGENI MAIN ROAD TURN RIGHT AT BOXER SHOPPING CENTER ENTER ?A? TAXI RANK EMPANGENI, RETURN SAME ROUTE TO MADADENI SECTION 6 NEWCASTLE.

12.14 2100F571005R10057656 - NEWCASTLE TO FRANKFORT

> FROM NEWCASTLE TAXI RANK EXIT WITH VOORTREKKER STREET AND TURN LEFT TO 34 KIRKLAND STREET AND TURN LEFT TO 31 ALLEN STREET AND TURN LEFT TO ROAD R34 TURN RIGHT TO R103 AND TURN LEFT TO R34 ENTER WITH BACK STREET FRANKFORT WITH RIGHT AND TURN RIGHT NAMAHADI STREET ENTER INTO APPROVED TAXI RANK IN FRANKFORT AND RETURN USING THE SAME ROUTE.

12.15 2100E52202BQ00057662 - NEWCASTLE TO NORMANDEEN

FROM NEWCASTLE TAXI RANK EXIT WITH TERMINUS STREET TURN LEFT WITH SUTHERLAND STREET TURN RIGHT WITH SCOTT STREET TO LENNOXTON WITH ROAD P39 TO NORMANDIEN PICK AND DROP RETURNING USING SAME ROUTE.

12.16 2202BO2207B500057663 - NEWCASTLE TO LITRECHT

> FROM NEWCASTLE TAXI RANK WITH VOORTREKKER STREET TURN LEFT TO 34 KIRKLAND STREET AND TURN LEFT TO 31 ALLEN STREET AND TURN LEFT TO JOIN N11 ROAD TURN RIGHT TO UTRECHT ROAD AND TURN LEFT TO UTRECHT INTO APPROVED TAXI RANK AND RETURN BACK USING THE

12.17 2100F521004P10057664 - NEWCASTLE TO DUNDEE

> FROM NEWCASTLE APPROVED TAXI RANK PROCEED ACROSS TERMINUS STREET, ENTER VOORTREKKER STREET TURN LEFT TO KIRKLAND STREET, TURN RIGHT ENTER ALLEN STREET, PROCEED TURN LEFT TO N11 PROCEED STRAIGHT TURN LEFT TO R621 VIA NDH ENTER PROCEED STRAIGHT VIA HUTTERNSPRUT TURN LEFT TO DUNDEE ENTER LANDMAN STREET TURN LEFT ENTER DUNDEE APPROVED TAXI RANK RETURN WITH

12.18 2202BR2100F500057612 - MADADENI (LIBRARY) TO NEWCASTLE

FROM MADADENI LIBRARY AND COMMUNITY HALL, TURN LEFT INTO BEER WHOLESALE, TURN RIGHT AT ROBOT, AND PROCEED TO AMAJUBA COLLEGE, MAGISTRATE OFFICE. OR FROM MADADENI LIBRARY, TURN RIGHT TO ROAD INTERSECTION BETWEEN SECTION 2 AND 3, TURN LEFT TO KWASBALI TAVERN (BETWEEN 2 AND 3), TURN LEFT METHODIST CHURCH, PROCEED TO SECTION 1 CLINIC, KHUZANI SHOPPING CENTRE, PROCEED STRAIGHT TO BE GARAGE, AMAJUBA DISTRICT MUNICIPALITY OFFICE, IKHWEZI SECTION/POLICE STATION, TURN RIGHT AT ROBOT, TURN RIGHT TO INGAGANE ROAD INTERSECTION. TURN RIGHT AT THE ROBOT CROSSING INGAGANE RIVER TO MATUKUSA NEW TOWNSHIP AT KEYWAY MOTORS (MATUKUSA) ROBOT PROCEED STRAIGHT TO RAILWAY STATION KARBOCHEM. TURN LEFT ENTER ROAD N11 AND RIGHT INTO ALLEN STREET TO NEWCASTLE INTO ARBOR PARK TOWN HOUSES, PROCEED ON ALLEN STREET ENTER NEWCASTLE. TURN LEFT AT KIRKLAND STREET, TURN RIGHT AT VOORTREKKER STREET PROCEED ACROSS TERMINUS STREET ENTER APPROVED NEWCASTLE TAXI RANK. RETURN WITH THE SAME ROUTE TO MADADENI TOWNSHIP

2202BR2100F500057613 - MADADENI (HIGH SCHOOL) TO NEWCASTLE
FROM MADADENI HIGH SCHOOL, TURN RIGHT AT EMATSHENI AMHLOPHE TO ENYOKENI SECTION 3, TURN LEFT VODACOM CONTAINERS TO
BHEKUKUPHIWA RESTAURANT, LEFT AT EHASHINI STOP TO ST JOHN CHURCH, TURN RIGHT TOWARDS SHOPRITE CENTRE, RIGHT AT CLINIC NO.7,
TO KWASBALI TAVERN, TURN LEFT AT METHODIST CHURCH, TO CLINIC NO.1 AT SECTION 1 TO SECTION1, TURN LEFT AT BP GARAGE, TO AMAJUBA
MUNICIPALITY OFFICE, INTO IKHWEZI SECTION, TO MADADENI POLICE STATION, TURN RIGHT AT ROBOT, RIGHT AT INGAGANE INTERSECTION
ROBOT, ENTER ROAD 0483 FROM UTRECHT, OSIZWENI TO NEWCASTLE, TURN RIGHT AT KEYWAY MOTORS TO EMABHODI, PROTECTION SERVICE
TURN ENTER RIGHT ALLEN STREET AT KEYWAY MOTORS PROCEED STRAIGHT, INTO RAILWAY STATION, KARBOCHEM OFF-RAMP TURN LEFT ENTER
N11, TURN RIGHT AT ALLEN STREET TO NEWCASTLE, PROCEED ON ALLEN STREET, TURN LEFT AT KIRKLAND STREET, TURN RIGHT AT
VOORTREKKER STREET, PROCEED ACROSS TERMINUS STREET ENTER APPROVED NEWCASTLE TAXI RANK. RETURN WITH SAME ROUTE TO
MADADENI TOWNSHIP MADADENI TOWNSHIP

STARTING POINT SAME AS ABOVE BUT AT KEYWAY MOTORS PROCEED STRAIGHT, TO RAILWAY STATION, TO KARBOCHEM OFF-RAMP, TURN LEFT ENTER N11, TURN RIGHT AT ALLEN STREET TO NEWCASTLE, PROCEED STRAIGHT INTO ARBOR PARK SUBURBS PROCEED ALONG TERMINUS STREET ENTER NEWCASTLE APPROVED TAXI RANK. RETURN SAME ROUTE TO MADADENI TOWNSHIP



LGKZNG12-2019-JUN

REGION: ALL

2202BR2100F500057615 - MADADENI TO NEWCASTLE (TEXTILE INDUSTRY) 12.20

2202BR2100F500057615 - MADADENI TO NEWCASTLE (TEXTILE INDUSTRY)
FROM ZENZELE SHOPPING CENTRE, TURN RIGHT AT MADADENI HOSPITAL, TURN LEFT AT THOKOZA SHOPPING CENTRE, TURN RIGHT AT SCHOOL
FOR DEAF, TURN LEFT CLINIC NO.5, SECTION5, VIA NTOBEKO L. P. SCHOOL, TURN LEFT OR RIGHT AMAJUBA COLLEGE, VIA MAGISTRATE OFFICE, VIA
POLICE STATION, TURN RIGHT TO INGAGANE INTERSECTION, TURN RIGHT AT THE ROBOT CROSSING INGAGANE RIVER, VIA MATUKUSA NEW
TOWNSHIP. AT KEWAY MOTORS (MATUKUSA) ROBOT TURN RIGHT AT INTERSECTION BETWEEN 5 AND 2 TOWARDS BEER WHOLESALE, TURN LEFT
AT ROBOT, PROCEED. TURN LEFT AT CLINIC 3 SECTION 3 VIA KWASIBALI TAVERN, TURN LEFT AT METHODIST, VIA SECTION I, VIA AMAJUBA DISTRICT
OFFICE, VIA KHUZANI SHOPPING CENTER, LEFT AT BP GARAGE, VIA MAGISTRATE VIA AMAJUBA DISTRICT, VIA IKHWEZI SECTION, TURN RIGHT AT
MADADENI POLICE STATION ROBOT, PROCEED STRAIGHT TURN RIGHT INTO P483 ROAD TO MATUKUSA NEW SETTLEMENT (PICK AND DROP)
PROCEED STRAIGHT, TURN AT KEWAY MOTORS INTO ASIPHEPHE ROAD PROCEED STRAIGHT ENTER ALBERT WESSELS DRIVE TO NEWCASTLE
TEXTLE MINISTRIES OFFI OAD AND LOAD ALLA ROBDOVED TAYLEANING. TEXTILE INDUSTRIES OFFLOAD AND LOAD ALL AROUND TEXTILE INDUSTRIES OR RETURN WITH SAME ROUTE TO MADADENI APPROVED TAXI RANK. PROCEED TURN LEFT AT CLINIC 3 SECTION 3 VIA KWASBALI TAVERN, LEFT AT METHODIST, VIA SECTION 1, VIA AMAJUBA DISTRICT OFFICE, VIA KHUZANI SHOPPING CENTER, LEFT AT BP GARAGE VIA MAGISTRATES OFFICE VIA AMAJUBA DISTRICT VIA IKHWEZI SECTION, RIGHT AT MADADENI POLICE STATION ROBOT, PROCEED TO NEWCASTLE OR RETURN WITH SAME ROUTE TO APPROVED CHECKERS TAXI RANK

12 21

2202BR2100F500057616 - MADADENI (KWAMSIMANGO) TO NEWCASTLE FROM BREWERY (SORGHUM BEER) TOWN MILES TAVERN (KWAMSIMANGO), TURN LEFT AT BREWERY, VIA ITHALA INDUSTRIAL SITE AT SECTION 6. TURN RIGHT ACROSS ROAD MOYOMUHLE TAXI RANK, TURN RIGHT AT KWADLAMINI CORNER HOUSE BETWEEN HOSPITAL AND SECTION 6, PROCEED STRAIGHT, TURN LEFT ZENZELE SHOPPING CENTER AT SECTION 5, PROCEED BETWEEN SECTION 5 AND MADADENI HOSPITAL. TURN RIGHT AT ROAD INTERSECTION SHORT HOMES. VIA CRIPPLE CENTRE VIA EDUCATION (OFFICE CIRCUIT OFFICE) ROAD BETWEEN SECTION 5 OPENING VELD, VIA AMAJUBA TECHNOLOGY CENTRE, LEFT ENTER ROAD FROM OLD KZT DEPOT, BEER WHOLESALER, VIA AMAJUBA COLLEGE, VIA MAGISTRATE OFFICE PROCEED STRAIGHT TO INGAGANE RIVER, VIA MATUKUSA NEW TOWNSHIP. AT KEWAY MOTORS (MATUKUSA) ROBOT PROCEED STRAIGHT VIA RAILWAY STATION, KARBOCHEM, TURN LEFT ENTER ROAD N11 AND RETURN RIGHT INTO ALLEN STREET TO NEWCASTLE, VIA ARBOR PARK TOWN HOUSES, PROCEED ON ALLEN STREET ENTER NEWCASTLE, TURN LEFT AT KIRKLAND STREET, TURN RIGHT AT VOORTREKKER STREET, PROCEED ACROSS TERMINUS ENTER APPROVED NEWCASTLE TAXI RANK. RETURN WITH SAME ROUTE TO MADADENI TOWNSHIP.

12.22 2202BR2202BR00057620 - MADADENI (JOBSTOWN / EMASONDEZA) TO MADADENI

FROM KWADANISA STOP JOBSTOWN, TURN RIGHT ON ROAD D1335, VIA ZUKA TRUST FARM, TURN LEFT JOBSTOWN SCHOOL AND ISIKHALISEZWE S. PRIMARY SCHOOL, PROCEED ACROSS THEKU RIVIA MASKRAAL PROCEED STRAIGHT, ENTER SECTION MADADENI, TURN RIGHT AT ISCOR HOSTEL, VIA ISCOR HOSTEL (INGQAYI HOSTEL) PROCEED STRAIGHT TURN LEFT AT EMATSHENI AMHLOPHE, TURN RIGHT AT CORNER HOUSE KWAMDLALOSE PROCEED STRAIGHT TURN LEFT SHOPRITE CHECKERS ENTER CHECKERS APPROVED TAXI RANK OFF-LOAD AND RETURN WITH SAME ROUTE TO MASONDEZA. ALTERNAIVE ROUTE FROM KWAMDLALOSE CORNER HOUSE PROCEED STRAIGHT VIA CHECKERS SHOPPING CENTER, VIA SECTION 3 CLINIC, TURN RIGHT AT ROAD INTERSECTION PROCEED STRAIGHT VIA KWASIBALI TURN LEFT AT METHODIST CHURCH PROCEED STRAIGHT VIA SECTION 1 TAXI RANK VIA EKHUZANI, VIA EMBONGOLWENI, VIA BP GARAGE, VIA IKHWEZI SECTION, VIA MADADENI POLICE STATION AT THE ROBOT TURN LEFT PROCEED STRAIGHT ENTER MAGISTRATE AND WELFARE OFFICE PARKING AND LOAD / OFFLOAD. RETURN THE SAME ROUTE TO MADADENI CHECKERS.

12.23 2202BR2202BR00057621 - MADADENI TO MADADENI (SIBHASHA KILBARCHAN)

FROM NEWCASTLE TAXI RANK, TURN LEFT INTO TERMINUS STREET, TURN RIGHT AT VOORTREKKER STREET, TURN LEFT AT KIRKLAND STREET, AND TURN RIGHT AT ALLEN STREET.

ALTERNATIVE.

FROM NEWCASTLE TAXI RANK, TURN RIGHT AT TERMINUS STREET, TURN LEFT AT SUTHERLAND STREET, TURN LEFT AT HOSPITAL VIA PROVINCIAL HOSPITAL NEWCASTLE PRISON TURN RIGHT INTO ALLEN STREET. PROCEED TURN RIGHT INTON 11 LADYSMITH ROAD. TURN RIGHT TO INDIAN VILLAGE RETURN SAME ROUTE ACROSS N11, LEFT INTO KILBARCHEN VILLAGE, TURN LEFT AT 4TH AVENUE RETURN SAME ROUTE TURN LEFT INTO KILBARCHEN VILLAGE, TURN LEFT AT 4TH AVENUE RETURN SAME ROUTE TURN LEFT INTO INGAGANE ROAD, TURN LEFT TO KILBARCHEN GOLF CLUB RETURN SAME ROUTE TURN LEFT, AT BUTHELEZI STREET VIA OLD POWERSTATION. PROCEED STRAIGHT INTO INGAGANE TOWNSHIP TURN LEFT INTO INGAGANE CLUB INTO 3RD AVENUE AT INGAGANE TOWNSHIP OFFICE RETURN WITH SAME ROUTE TO MADADENI.

ALTERNATIVE.

ROUTE FROM NEWCASTLE TAXI RANK PROCEED ACROSS TERMINUS STREET, TURN LEFT AT VOORTREKKER STREET, TURN RIGHT AT KIRKLAND STREET, PROCEED STRAIGHT TURN LEFT AT SUTHERLAND STREET VIA PICK N PAY SHOPPING CENTER VIA TECHNIKON SA. TURN LEFT AT HOSPITAL STREET PROCEED STRAIGHT TURN RIGHT ALLEN STREET VIA ARBOR PARK SUBURB, TURN LEFT ENTER N11 TURN RIGHT INTO P483 ROAD TO MADADENI, OSIZWENI AND UTRECHT, TURN RIGHT KARBOCHEM VIA KARBOCHEM PROCEED STRAIGHT VIA ROY POINT CEMETERY, PROCEED STRAIGHT ENTER VEZIBUHLE SETTLEMENT (KNOWN AS EMPONGPONGWENI) RETURN WITH THE SAME ROUTE TO NEWCASTLE APPROVED TAXI RANK. ALTERNATIVE TO ROUTE 11TURN RIGHT TO BALLANGEIGCH AND RETURN AND TURN LEFT TO VEZIBUHLE.

12.24 2202BR2202BS00057622 - MADADENI TO OSIZWENI

FROM MADADENI TO OSIZWENI TOWNSHIP FROM MAGISTRATE OFFICE, MADADENI TOWNSHIP, TURN LEFT ENTER ROAD BETWEEN SECTION 2 AND MUNICIPALITY OFFICES. TURN RIGHT AT BP GARAGE PROCEED STRAIGHT VIA IMBONGOLWENI CHURCH, VIA KHUZANI SHOPPING CENTRE VIA MUNICIPALITY OFFICES. TURN RIGHT AT BP GARAGE PROCEED STRAIGHT VIA IMBONGOLWENI CHURCH, VIA KHUZANI SHOPPING CENTRE VIA METHODIST CHURCH. SECTIONS 1 PROCEED STRAIGHT AT FOUR WAY STOP ON ROAD BETWEEN RIVERSIDE HOUSES AND SECTION 3 TURN RIGHT AT KWAMABOYA. VIA EHASHINI STOP. VIA ST HOHN CHURCH, TURN RIGHT AT CHECKERS SHOPPING CENTER VIA CLINIC SECTION 3, TURN LEFT AT CLINIC, AND PROCEED VIA MADADENI LIBRARY, VIA BEER WHOLESALE DEPORT, VIA MAZIBUYE TESTING STATION. PROCEED STRAIGHT, AT ZENZELE SHOPPING CENTER, TURN RIGHT AND TURN LEFT VIA MADADENI HOSPITAL ROAD BETWEEN SECTION 6 AND MADADENI HOSPITAL, TURN LEFT AT MAZULU HIGH SCHOOL, TURN RIGHT AT ROAD INTERSECTION (60AD BETWEEN SECTION 6 AND SECTION?), VIA MADODA SHOPPING ENTERPRISE, TURN RIGHT AT MADADENI BREWERY VIA MOYOMUHLE TAXI RANK, TURN LEFT AT THE ROBOT ENTER ROAD TO OSIZWENI AND UTRECHT VIA NINE MILE STOP, VIA BLAAUBOSCH AREA, TURN RIGHT AT EMPANGENI, TURN LEFT ENTER OSIZWENI TOWNSHIP (SOUTH), PROCEED STRAIGHT VIA QHUBIMFUNDO S. P. SCHOOL AND VIA XOLANI HIGH SCHOOL. TURN RIGHT AT KWAMASHU STOP. TURN LEFT AT MPHAZIMA RESTAURANT AND HLANGANANI SHOPPING CENTRE, PROCEED STRAIGHT, TURN RIGHT AT ROAD INTERSECTION VIA OSIZWENI BUSINESS ARE, VIA POST OFFICE (OSIZWENI) AND S.A.P.S. STATION, TURN LEFT PROCEED STRAIGHT TO TOP TANK, TURN LEFT KWAMBHOKO (SAND SUPPLY DEPORT) VIA LONG HOMES HOUSING, TURN RIGHT AT MATSHEKETSHENI SECTION, VIA KWA BOB SHOPPING CENTRE, AND MASKOPHASINI, TURN LEFT AT DEPOT. ON THE THIRD ROAD FROM KHUZANI SHOPPING CENTRE, TURN RIGHT VIA KWAMAKHANYA SHOPPING CENTER, TURN RIGHT AT KWA VILAKAZI CORNER HOUSE, VIA 5 STAR CENTRE AND FIRE STATION OSIZWENI, AND TURN RIGHT AT T.V. LIQUOR STORE. PROCEED STRAIGHT VIA KAKALASPAN AREA (RURAL AREA) VIA MILLENNIUM CASH STORE. EMPOMPINI RETURN SAME ROUTE TO MADADENI TOWNSHIP

12.25 2100F52202BQ00057623 - NEWCASTLE TO NEWCASTLE (IMPONDO/BAHLOKAZI)

FROM NEWCASTLE APPROVED TAXI RANK, TURN RIGHT AT TERMINUS STREET, TURN LEFT AT GURTHERLAND STREET, TURN RIGHT AT SCOTTS STREET, VIA PICK N PAY SHOPPING CENTRE, PROCEED STRAIGHT VIA CAPRICORNA HOTEL, ENTER BOUNDARY STREET AT LENOXTON TOWNSHIP, PROCEED VIA CALTEX GARAGE (PETROL), VIA RICHVIEW CIVIC HALL, VIA BABS SCRAP YARD, VIA NCANDU COMBINED SCHOOL, TURN LEFT AT CHEMSFORD ROAD, VIA FARMERS ASSOCIATION AUCTION SALE, TURN RIGHT TO ROAD D502 TO EKUSENI YOUTH DEVELOPMENT CENTRE, ENTER CHEMPSFORD ROAD, PROCEED STRAIGHT. AT CHEMPSFORD DAM, TURN RIGHT INTO ROAD R621 TO BAHLOKAZI HIGH SCHOOL. RETURN WITH THE SAME ROAD R621 FROM HAIGH SCHOOL VIA CHEMSFORD WATER WORKS. RETURN WITH THE SAME ROUTE FROM GIJIMA SCHOOL R621, TURN PICHT AT CHEI MSFORD DAM BETLIPN WITH THE SAME POLITE TO NEWCASTI E APPROVED TAY DANK RIGHT AT CHELMSFORD DAM. RETURN WITH THE SAME ROUTE TO NEWCASTLE APPROVED TAXI RANK



LGKZNG12-2019-JUN **REGION: ALL**

2202BR2100F500057624 - MADADENI TO NEWCASTLE 12.26

FROM P1 SECTION 7(P) PROCEED STRAIGHT TO KWAMAKHULUKHULU SUPERMARKET, TURN LEFT AT THE CORNER PROCEED STRAIGHT, TURN FROM P1 SECTION 7(P) PROCEED STRAIGHT TO KWAMAKHULUKHULU SUPERMARKET, TURN LEFT AT THE CORNER PROCEED STRAIGHT, TURN RIGHT ENGULUBENI OR KUSAKUSA ENTER M-SECTION 7, VIA EYAKHO SHOPPING COMPLEX PROCEED STRAIGHT VIA EKHAMDUZE STORE, TURN LEFT AT LOKOTHWAYO BRICK & TILE SUPPLY, TURN RIGHT AT EKHAMDUZELIQUOR STORE ENTER L SECTION PROCEED, STRAIGHT TURN RIGHT, AT INTERSECTION, ENTER ROAD BETWEEN SECTION 7 (LO AND SECTION 6, TURN LEFT PROCEED STRAIGHT, VIA AMAZULU HIGH SCHOOL, TURN LEFT AT EYETHU MOTORS SPARES. PROCEED STRAIGHT ON ROAD BETWEEN MADADENI HOSPITAL AND SECTION 6, TURN LEFT AT ZENZELE SHOPPING CENTRE ENTER ROAD BETWEEN SECTION 5 MADADENI HOSPITAL, PROCEED STRAIGHT TURN RIGHT ENTER ROAD SECTION 5 AND OPEN VELD, VIA CRIPPLE CENTRE, VIA CIRCUIT OFFICE, VIA AMAJUBA TECHNOLOGY CENTRE PROCEED STRAIGHT TURN LEFT, VIA AMAJUBA COLLEGE, VIA MAGISTRATES OFFICE, VIA MADADENI POLICE STATION PROCEED STRAIGHT ACROSS ROBOT, TURN RIGHT ENTER ALBERT WESSELS DRIVE, VIA EMABHODINI PROCEED STRAIGHT VIA ENGINE GARAGE, PROCEED STRAIGHT ACROSS ROBOT, TURN RIGHT ENTER ALBERT WESSELS DRIVE, VIA EMABHODINI PROCEED STRAIGHT VIA ENGINE GARAGE, PROCEED STRAIGHT ACROSS 4 WAY STOP TURN RIGHT AT ROBOT INTO FARADAY STREET, VIA KADBRO VEHICLE TESTING ENTER HARDWICK STREET, TURN OR PROCEED STRAIGHT, VIA VLAM CRESCENT TURN RIGHT AT HARDWICK STREET, TURN LEFT AK KIRKLAND STREET, TURN RIGHT AT VOORTREKKER STREET PROCEED STRAIGHT, TURN LEFT ALLERN STREET PROCEED STRAIGHT TO P1 SECTION?

2100F52207I010057635 - NEWCASTLE TO MONDLO 12.27

2100F52207/0100057639 - NEWCASTLE TO MONDLO FROM APPROVED TAXI RANK IN NEWCASTLE PROCEED STRAIGHT ACROSS TERMINUS STREET INTO VOORTREKKER STREET, TURN LEFT AT KIRKLAND STREET, TURN RIGHT AT ALLEN STREET PROCEED STRAIGHT, VIA ARBOR PARK SUBURB. TURN LEFT ENTER N11 ROAD, TURN RIGHT INTO P483 ROAD VIA OSIZWENI TO UTRECHT, TURN RIGHT AT UTRECHT ROAD INTERSECTION ENTER ROAD R34 ROAD. PROCEED STRAIGHT AT BLOOD RIVER PROCEED STRAIGHT ACROSS R33 ROAD ENTER P54 ROAD TO NQUTTHI, TURN LEFT AT KWAGRACE SHOPPING CENTRE PROCEED STRAIGHT ON THAT ROAD ENTER MONDLO. TURN LEFT TO MONDLO TAXI RANK. RETURN SAME ROUTE TO NEWCASTLE.

2100F52207GY10057636 - NEWCASTLE TO NQUTU 12.28

FROM APPROVES TAXI RANK IN NEWCASTLE PROCEED STRAIGHT ACROSS TERMINUS STREET INTO VOORTREKKER STREET, TURN LEFT AT KIRKLAND STREET, TURN RIGHT AT ALLEN STREET PROCEED STRAIGHT, VIA ARBOR PARK SUBURB, TURN LEFT ENTER N11 ROAD THEN TURN RIGHT INTO P483 ROAD VIA OSIZWENI ROAD TO UTRECHT, TURN RIGHT AT UTRECHT ROAD INTERSECTION ENTER R34 ROAD. PROCEED STRAIGHT AT BLOOD RIVER CROSSROAD PROCEED ACROSS R33 ROAD ENTER P54 ROAD TO NQUTHU APPROVED TAXI RANK DESTINATION, RETURN SAME ROUTE TO NEWCASTLE.

2202BQ2207J810057637 - NEWCASTLE TO PAULPIETERSBURG FROM NEWCASTLE TAXI RANK. PROCEED STRAIGHT ACROSS TERMINUS STREET INTO VOORTREKKER STREET PROCEED STRAIGHT. TURN LEFT AT KIRKLAND STREET, TURN RIGHT AT ALLEN STREET PROCEED STRAIGHT VIA ARBOR PARK SUBURB, TURN LEFT ENTER N11 ROAD PROCEED STRAIGHT, TURN RIGHT INTO P483 VIA OSIZWENI TO UTRECHT, TURN RIGHT AT UTRECHT ROAD INTERSECTION ENTER R34 ROAD PROCEED STRAIGHT, TURN LEFT AT BLOOD RIVER ENTER R33 ROAD AND R34 PROCEED STRAIGHT TO VRYHEID, TURN LEFT AT STILWATER BP GARAGE PROCEED STRAIGHT ENTER R33 ROAD TO PAULPIETERSBURG TURN RIGHT AT KRUGER STREET PROCEED STRAIGHT ENTER PAULPIETERSBURG TAXI RANK. RETURN SAME ROUTE TO NEWCASTLE.

12 30 2202BO2100HB10057641 - NEWCASTLE TO PONGOLA

2202502 100H51005/641 - NEWCASTLE TO FONGULA
FROM NEWCASTLE TAXI RANK PROCEED STRAIGHT ACROSS TERMINUS STREET TURN LEFT AT KIRKLAND STREET TURN RIGHT AT ALLEN STREET
(MAIN STREET) PROCEED STRAIGHT TO ARBOR PARK SUBURB TURN LEFT ENTER N11 ROAD, PROCEED STRAIGHT TURN RIGHT INTO R483 TO
OSIZWENI, UTRECHT TURN RIGHT AT UTRECHT ROAD INTERSECTION ENTER R34 ROAD PROCEED STRAIGHT TURN LEFT AT BLOODRIVER ROAD
INTERSECTION ENTER R33 AND R34 PROCEED STRAIGHT TO STILWATER BP GARAGE TURN RIGHT AT CROSS ROAD BEFORE REACHING VRYHEID PROCEED ON R34 TO BHEKZULU TOWNSHIP ENTER R69 ROAD. TO LOUWSBURG TURN LEFT AT ROAD INTERSECTION ENTER R66 ROAD TO MAGUDU, TURN LEFT ENTER N2 ROAD PROCEED STRAIGHT ENTER PONGOLA TAXI RANK RETURN SAME ROUTE TO NEWCASTLE.

FROM KWAHOFINA ECANAN SECTION NEW SETTLEMENT HOUSING AND THE RIVERSIDE PROCEED STRAIGHT ON ROAD BETWEEN SECTION 3 AND RIVERSIDE HOUSING AT FOUR WAY STOP PROCEED STRAIGHT VIA METHODIST CHURCH VIA SECTION 1 CLINIC AND TAXI RANK, TURN RIGHT AT IRIVERSIDE HOUSING AT FOUR WAY STOP PROCEED STRAIGHT VIA METHODIST CHURCH VIA SECTION 1 CLINIC AND TAXI RANK, TURN RIGHT AT SECTION 1 RANK PROCEED STRAIGHT, TURN LEFT AT KWAMAVUSO CORNER HOUSE PROCEED STRAIGHT, TURN LEFT AT LUTHERAN CHURCH PROCEED STRAIGHT, TURN RIGHT EMBONGOLWENI CHURCH, VIA BP GARAGE, VIA AMAJUBA DISTRICT OFFICE IKHWEZI SECTION AND VIA SAPS STATION MADADENI AT ROBOT, TURN RIGHT TO INGAGANE INTERSECTION, TURN RIGHT AT THE ROBOT CROSSING INGAGANE RIVER VIA RAILWAY STATION MATUKUSA NEW TOWNSHIP AT KEYWAY MOTORS (MATUKUSA) ROBOT PROCEED STRAIGHT VIA RAILWAY STATION KARBOCHEM, TURN LEFT ENTER ROAD N11 AND TURN RIGHT INTO ALLEN STREET TO NEWCASTLE, VIA ARBOR PARK TOWN HOUSES, PROCEED ON ALLEN STREET ENTER NEWCASTLE, TURN LEFT AT KIRKLAND STREET, TURN RIGHT AT VOORTREKKER STREET PROCEED STRAIGHT ACROSS TERMINUS STREET TAXI RANK. RETURN WITH THE SAME ROUTE TO MADADENI TOWNSHIP.

TURN RIGHT AT KEYWAY MOTORS ROBOT INTO ALBERT WESSELS ROAD VIA EMABHODINI NEWCASTLE TEXTILE INDUSTRIES AND HEAVY ENGINEERING INDUSTRY. PROCEED STRAIGHT VIA ENGINE GARAGE. VIA FOUR WAY STOP PROCEED STRAIGHT, TURN RIGHT AT ROBOT VIA KARDBRO TESTING STATION, TURN RIGHT ENTER HARDWICK STREET, TURN LEFT AT KINGS HOTEL INTO HARDING STREET PROCEED STRAIGHT, TURN RIGHT AT BP GARAGE AND BRAD LOWS FURNISHERS, INTO ALLEN STREET PROCEED STRAIGHT, TURN LEFT AT KIRKLAND STREET, TURN RIGHT INTO VOORTREKKER STREET PROCEED STRAIGHT ACROSS TERMINUS STREET ENTER NEWCASTLE APPROVED TAXI RANK. RETURN WITH SAME ROUTE TO MADADENI TOWNSHIP



LGKZNG12-2019-JUN

REGION: ALL

Application Number: APP0112461 1)

3) Applicant: J BOWERS ID NO. 5104225585087

Association: MADADENI TAXI OWNERS ASSOCIATION

Existing Licence Holder: NOT APPLICABLE 5) **ID NO. NOT APPLICABLE**

Type of application: NEW OPERATING LICENCE 7)

Vehicle Type: MINIBUS

Region: AMAJUBA 11)

Gazette Number: LGKZNG12-2019-JUN 2)

4) Applicant Address: O BOX14258 MADADENI KWAZULU-NATAL 2951

Existing Licence Holder Address: 6)

NOT APPLICABLE

Operating Licence Number: LGKZN0103000451 8)

1 X 13 (SEATED) + 0 (STANDING) 10)

12.1

2202BR2202BQ00057614 - MADADENI (KWABESTER) TO NEWCASTLE
FROM KWABESTER (TURN OFF TO ISCOR), VIA HOSTEL, VIA EGESINI, RIGHT AT ROAD INTERSECTION, RIGHT AT ZENZELE T-JUNCTION (BETWEEN 4
AND 5), VIA WALL TO WALL SHOP, VIA SURGERY, VIA EZINCWADINI, VIA MAZIBUYE TESTING STATION, LEFT OF RIGHT VIA AMAJUBA COLLEGE, VIA
MAGISTRATES OFFICE, VIA POLICE STATION, TURN RIGHT AT INGAGANE INTERSECTION AND ROBOT. AT KEYWAY MOORS PROCEED STRAIGHT VIA
RAILWAY STATION, VIA KARBOCHEM, TURN LEFT OR ENTER N11 ROAD, TURN RIGHT AT ALLEN STREET, VIA ARBOR PARK, POLICE
STATION/NEWCASTLE HIGH SCHOOL, TURN LEFT AT KIRKLAND STREET, TURN RIGHT AT VOORTREKKER STREET PROCEED ACROSS TERMINUS
STREET ENTER APPROVED NEWCASTLE TAXI RANK. RETURN WITH SAME ROUTE TO MADADENI TOWNSHIP OR FROM BESTER STOP T-DISJUNCTION
(ISCOR PTY LTD), TURN OFF. TURN LEFT AT EMATSHENI AMHLOPHE PROCEED STRAIGHT VIA OLD KZT DEPOT, VIA WORLD OF PRAISE CHURCH,
TURN RIGHT AT T-JUNCTION, TURN LEFT AT ROBOT BEER WHOLESALE, ENTER ROAD BETWEEN SECTION 2 EAST AND SECTION 5 WEST, TURN
RIGHT PROCEED ON ROAD, VIA SECTION 5, AMAJUBA COLLEGE, MAGISTRATES OFFICE AND POLICE STATION PROCEED TO INGAGANE T-JUNCTION,
TURN RIGHT TO INGAGANE INTERSECTION. AT KEWWAY MOTORS (MATUKUSA) ROBOT PROCEED STRAIGHT VIA RAILWAY STATION KARBOCHEM,
TURN LEFT ENTER ROAD 11 AND TURN RIGHT INTO ALLEN STREET TO NEWCASTLE. VIA ARBOR PARK TOWN HOUSES, PROCEED ON ALLEN STREET
ENTER NEWCASTLE, TURN LEFT AT KIRKLAND STREET, TURN RIGHT AT VOORTREKKER STREET PROCEED ACROSS TERMINUS STREET ENTER
APPROVED NEWCASTLE TAXI RANK. RETURN WITH SAME ROUTE TO MADADENI (KWANNYEMBE) TO NEWCASTLE

12.2

2202BR2100F500057617 - MADADENI (KWANYEMBE) TO NEWCASTLE FROM N SECTION TAXI RANK KWANYEMBE, TURN RIGHT ENTER P SECTION ENTER ROAD FROM P1 STOP, VIA POST BOX, TURN LEFT AT STAFFORD CLINIC OR RIGHT. TURN RIGHT ENTER M SECTION. TURN RIGHT AT ROAD INTERSECTION VIA DEDANGIFUNDE HIGH SCHOOL, TURN LEFT MUZIKAYISE JUNIOR PRIMARY, TURN RIGHT ENTER L SECTION STRAIGHT TURN LEFT ON ROAD BETWEEN SECTION 7 AND SECTION 6 TO MADADENI MUZIKAYISE JUNIOH PHIMARY, IUNH HIGHT ENTER ESECTION STRAIGHT TURN LEFT ON ROAD BETWEEN SECTION 7 AND SECTION 8 TO MADADE!
BREWERY VIA VIRGINIA SUPERMARKET, VIA MADADENI LIGHT INDUSTRIES, VIA BINDA HARDWARE MOYOMUHLE TAXI RANK AND COMMUNITY
CENTRE. AT ROBOT TURN RIGHT ENTER MAIN ROAD P483 FROM NEWCASTLE TO OSIZWENI, BUFFALO FLATS AND UTRECHT TO NEWCASTLE AT
INGAGANE ROBOT CROSS-OVER INGAGANE RIVER TURN LEFT AT KEYWAY MOTORS ROBOT INTO ASIPHEPHE ROAD ENTER ALBERT WESSELS AT
ROAD. VIA LIGHT AND TEXTILE INDUSTRIES EMABHODINI TO NEWCASTLE VIA PROTECTION SERVICE TURN RIGHT ALLEN STREET PROCEED TURN
LEFT AT KIRKLAND STREET, TURN RIGHT AT VOORTREKKER STREET PROCEED ACROSS TERMINUS STREET, ENTER APPROVED NEWCASTLE TAXI RANK. RETURN WITH SAME ROUTE TO MADADAENI TOWNSHIP

12.3 2202BR2100F500057619 - MADADENI (LISTER FARM) TO NEWCASTLE

2202BR2100F500057619 - MADADENI (LISTER FARM) TO NEWCASTLE LISTER FARM/SIZANANI SCHOOL GRAVEL ROAD, VIA SIZAMOKUHLE PRIMARY, VIA FAMILY PACK STORE, TURN RIGHT STRAIGHT, ACROSS THE THEKU RIVER/BUTHELEZI SHOP 1087, VIA HLONIPHANI REST ON THE RIGHT, ENTER P 1 SECTION (MTN ARIAL) BUHLEBOMSHADO SHOP, TURN LEFT AT MKHULUKHULU STORE, TURN RIGHT AT KUSAKUSA/SOMETHING XM SECTION, VIA EYAKHO COMPLEX GO STRAIGHT VIA EKUPHAKAMENI STORE, TURN LEFT AT LOKOTHWAYO BRICK BLOCKS, TURN RIGHT AT EKHAMDUZE LIQUOR STORE L SECTION, VIA MADODA BUTCHERY AND CAFÉ ENTERPRISE, TURN RIGHT AT MADADENI BREWERY VIA VIRGINIA SUPERMARKET, VIA MADADENI LIGHT TEXTILE INDUSTRIES, VIA BINDA BUILDING MATERIAL SUPPLY STORE, STRAIGHT MOYOMUHLE TAXI RANK VIA COMMUNITY CENTRE. AT ROBOT TURN RIGHT ENTER MAIN ROAD FROM NEWCASTLE TO OSIZWENI UTRECHT- STRAIGHT ACROSS INGAGANE RIVER ROBOT TO THE NEXT ROBOT VIA KEYWAY MOTORS, RETURN RIGHT TO ALBERT WESSELS DRIVE OR STRAIGHT, VIA RAILWAY STATION KARBOCHEM OFF-RAMP, TURN LEFT ENTER N11 ABOUT 1 KILOMETER DRIVE TURN RIGHT INTO ALLEN STREET, VIA ARBOR PARK STRAIGHT INTO TOWN (ALLEN STREET) TURN LEFT AT KIRKLAND STREET, TURN RIGHT AND DRIVE ACROSS STREET ENTER APPROVED NEWCASTLE TAXI RANK.

12.4

2100F52207J510057625 · NEWCASTLE (MADADENI 6) TO VRYHEID FROM NEWCASTLE TAXI RANK IN NEWCASTLE PROCEED STRAIGHT FROM NEWCASTLE TAXI RANK AND FROM MADADENI SECTION 6 TO VRYHEID FROM NEWCASTLE TAXI RANK IN NEWCASTLE PROCEED STRAIGHT ACROSS TERMINUS STREET, INTO VOORTREKKER STREET, TURN LEFT AT KIRKLAND STREET, TURN RIGHT AT ALLAN STREET (MAIN STREET) PROCEED STRAIGHT VIA ARBOR PARK SUBURBS, TURN LEFT ENTER N11 ROAD PROCEED STRAIGHT, TURN RIGHT INTO P483 PROCEED STRAIGHT TURN LEFT AT CAVERN ROBOT TO (PICK UP POINT) SECTION 6 RETURN THE SAME ROAD TO CAVERN ROBOT, TURN LEFT AT ROBOT, ENTER P483 ROAD, VIA OSIZWENI TO UTRECHT, TURN RIGHT AT UTRECHT ROAD INTERSECTION ENTER R34 ROAD PROCEED.

12.5 2100F52202EN10057626 - NEWCASTLE TO ESTCOURT

FROM NEWCASTLE APPROVED TAXI RANK, TURN RIGHT AT VOORTREKKER, TURN LEFT TO KIRKLAND STREET, TURN RIGHT ENTER ALLEN STREET, TURN RIGHT TO N11, TURN LEFT TO HELPMEKKAR, TURN TO PETERS ROAD, TURN RIGHT TO COLENSE ROAD, TURN LEFT TO R103, ENTER ALEXANDRA ROAD, TURN RIGHT TO HARDING STREET ENTER APPROVED ESTCOURT TAXI RANK. RETURN WITH THE SAME ROUTE TO NEWCASTLE.

2100F52100BF10057627 - NEWCASTLE TO LADYSMITH.
FROM NEWCASTLE APPROVED TAXI RANK PROCEED ACROSS TERMINUS STREET ENTER VOORTREKKER STREET TURN LEFT AT KIRKLAND STREET,
TURN RIGHT ENTER ALLEN STREET, TURN RIGHT TO N11 JOIN CRAWCHAW STREET, TURN LEFT ENTER LADYSMITH APPROVED TAXI RANK RETURN WITH THE SAME ROUTE TO NEWCASTLE

12.7

2100F522068T10057628 - NEWCASTLE TO PITERMARITZBURG.
FROM NEWCASTLE APPROVED TAXI RANK PROCEED ACROSS TERMINUS STREET, ENTER VOORTREKKER STREET, TURN LEFT TO KIRKLAND
STREET, TURN RIGHT ENTER ALLEN STREET, TURN LEFT TO N11, TURN LEFT TO HELPMEKKAR ROAD, TURN RIGHT TO PETERS ROAD THROUGH
INDUSTRIAL, TURN RIGHT EN COLENSO ROAD, TURN RIGHT TONS, TURN LEFT TO CHURCH STREET, TURN LEFT TO EAST STREET ENTER
PIETERMARITZBURG APPROVED TAXI RANK. RETURN WITH THE SAME ROUTE TO NEWCASTLE.

2100F52206LS10057629 - NEWCASTLE TO DURBAN
FROM NEWCASTLE APPROVED TAXI RANK, PROCEED ACROSS TERMINUS STREET, TURN RIGHT AT VOORTREKKER STREET, TURN LEFT INTO
KIRKLAND STREET, TURN RIGHT ENTER ALLEN STREET PROCEED STRAIGHT, TURN RIGHT TO N11, TURN LEFT TO HELPMEKKAR, TURN RIGHT TO
PETERS ROAD, TURN RIGHT TO COLENSO ROAD, TURN LEFT TO R103, TURN LEFT TO N3, TURN LEFT TO ALICE STREET, TURN LEFT TO ALBERT
ROAD, TURN RIGHT TO MNGENI ROAD ENTER APPROVED DURBAN TAXI RANK CORNER OF UMNGENI ROAD AND OSBORN ROAD. RETURN WITH THE SAME ROUTE TO NEWCASTLE.

2202BR2202BR00057631 - MADADENI TO ALL SECTIONS 12.9

FROM MADADENI SHOPRITE SHOPPING CENTRE TO ALL SECTIONS WITHIN MADADENI TOWNSHIP. PICK AND DROP TO AND FROM AND TURN TO MADADENI SHOPPING CENTRE.

12.10

2202BQ2100F500057632 - NEWCASTLE TAXI RANK TO NEWCASTLE TOWNLANDS
FROM TAXI RANK INTO TERMINUS STREET TURN LEFT AT VOORTREKKER STREET TURN LEFT INTO KIRKLAND STREET, TURN LEFT INTO ALLEN
STREET, PROCEED STRAIGHT TURN RIGHT AT DRAKENSBURG DRIVE PROCEED STRAIGHT, VIA MONTE VISTA, TURN LEFT INTO AQUAMARINE DRIVE,
TURN RIGHT INTO AMETHYST ROAD PROCEED STRAIGHT TURN RIGHT AT DRAKENSBURG DRIVE, TURN LEFT INTO VICTORIA ROAD PROCEED
STRAIGHT VIA AMAJUBA LODGE, CHECKERS SHOPPING CENTRE, TURN RIGHT AT ROBOT INTO ALLEN STREET PICK AND DROP TO AND FROM.
RETURN WITH SAME ROUTE TO NEWCASTLE TAXI RANK.



LGKZNG12-2019-JUN **REGION: ALL**

2100F522076I10057639 - NEWCASTLE TO NONGOMA 12.11

MADADENI TO SECTION 6 IN NEWCASTLE TO NONGOMA.
FROM MADADENI SECTION 6 IN NEWCASTLE TO NONGOMA.
FROM MADADENI SECTION 6 PROCEED STRAIGHT TO CAVAN FARM ROBOT, TURN LEFT ROAD INTERSECTION ENTER P483 ROAD, VIA OSIZWENI TO UTRECHT, TURN RIGHT AT UTRECHT ROAD INTERSECTION ENTER R34 ROAD PROCEED STRAIGHT VIA NHLAZADELO SCHOOL, TURN LEFT AT BLOOD RIVER ENTER R33 AND R34 TO VRYHEID PROCEED STRAIGHT AT CROSS ROADS BEFORE REACHING VRYHEID ON REACHING R34 ROAD PROCEED STRAIGHT VIA BHEKUZULU TOWNSHIP ENTER R69 ROAD LOUWSBURG, PROCEED STRAIGHT VIA DRIEFONTEIN, VIA CORONATION, TURN RIGHT ENTER R618 ROAD VIA NGOME FOREST, VIA BENEDICT HOSPITAL TO NONGOMA TOWN PROCEED STRAIGHT ENTER NONGOMA TAXI RANK, RETURN SAME ROUTE TO MADADENI SECTION 6 AND NEWCASTLE

12.12 2100F521005B10057640 - NEWCASTLE TO EMPANGENI.

2100521005610057640 - NEWCASTLE TO EMPANGENI.
FROM MADADENI SECTION 6 AND NEWCASTLE TAXI RANK. FROM NEWCASTLE TAXI RANK PROCEED ACROSS TERMINUS STREET INTO
VOORTREKKER STREET, TURN LEFT AT KIRKLAND STREET, TURN RIGHT AT ALLEN STREET PROCEED STRAIGHT VIA ARBOR PARK SUBURB, TURN
LEFT INTO N11 ROAD PROCEED STRAIGHT TURN RIGHT TO P483 ROAD VIA BLAAUBOSCH OSIZWENI TO UTRECHT, TURN RIGHT AT UTRECHT ROAD
INTERSECTION ENTER R34 ROAD PROCEED STRAIGHT VIAN LEFT AT BLOODRIVER ENTER R33 ROAD AND R34 PROCEED STRAIGHT VIA STILWATER
BP GARAGE ON ROAD TO VRYHEID, TURN RIGHT AT CROSS ROADS BEFORE ENTERING VRYHEID PROCEED ON R34 ROAD VIA VRYHEID PROCEED
STRAIGHT VIA MELMOTH, TURN LEFT AT ENKWALINI NDUNDULU AREA
ENOVED SURGENTED RAS TAXI PANKE RIGHT AT PROCEED STRAIGHT ON R34 ENTER EMPANGENI MAIN ROAD TURN RIGHT AT
ENOVED SURGENTED RAS TAXI PANKE REPROPER DET LIED ROADEN BEGETON & NEWCASTLE

ROAD TO THE TO MAD AND THE PARKET TO THE PROCEED TO THE TO MAD ADDEN BEGTON & NEWCASTLE

ROAD TO THE TOWN TO THE TOWN THE TOWN THE PROCEED TOWN TO THE TOWN THE TOWN THE TOWN THE PROCEED TOWN TO THE TOWN THE BOXER SHOPPING CENTER ENTER ?A? TAXI RANK EMPANGENI, RETURN SAME ROUTE TO MADADENI SECTION 6 NEWCASTLE

12.13 2100F571005R10057656 - NEWCASTLE TO FRANKFORT

FROM NEWCASTLE TAXI RANK EXIT WITH VOORTREKKER STREET AND TURN LEFT TO 34 KIRKLAND STREET AND TURN LEFT TO 31 ALLEN STREET AND TURN LEFT TO ROAD R34 TURN RIGHT TO R103 AND TURN LEFT TO R34 ENTER WITH BACK STREET FRANKFORT WITH RIGHT AND TURN RIGHT NAMAHADI STREET ENTER INTO APPROVED TAXI RANK IN FRANKFORT AND RETURN USING THE SAME ROUTE.

12.14 2100F52202BQ00057662 - NEWCASTLE TO NORMANDEEN

FROM NEWCASTLE TAXI RANK EXIT WITH TERMINUS STREET TURN LEFT WITH SUTHERLAND STREET TURN RIGHT WITH SCOTT STREET TO LENNOXTON WITH ROAD P39 TO NORMANDIEN PICK AND DROP RETURNING USING SAME ROUTE.

12.15 2202BQ2207B500057663 - NEWCASTLE TO UTRECHT

> FROM NEWCASTLE TAXI RANK WITH VOORTREKKER STREET TURN LEFT TO 34 KIRKLAND STREET AND TURN LEFT TO 31 ALLEN STREET AND TURN LEFT TO JOIN N11 ROAD TURN RIGHT TO UTRECHT ROAD AND TURN LEFT TO UTRECHT INTO APPROVED TAXI RANK AND RETURN BACK USING THE SAME ROUTE

12.16 2100E521004P10057664 - NEWCASTLE TO DUNDEE

FROM NEWCASTLE APPROVED TAXI RANK PROCEED ACROSS TERMINUS STREET, ENTER VOORTREKKER STREET TURN LEFT TO KIRKLAND STREET, TURN RIGHT ENTER ALLEN STREET, PROCEED TURN LEFT TO N11 PROCEED STRAIGHT TURN LEFT TO R621 VIA NDH ENTER PROCEED STRAIGHT VIA HUTTERNSPRUT TURN LEFT TO DUNDEE ENTER LANDMAN STREET TURN LEFT ENTER DUNDEE APPROVED TAXI RANK RETURN WITH

2202BR2100F500057612 - MADADENI (LIBRARY) TO NEWCASTLE
FROM MADADENI LIBRARY AND COMMUNITY HALL, TURN LEFT INTO BEER WHOLESALE, TURN RIGHT AT ROBOT, AND PROCEED TO AMAJUBA
COLLEGE, MAGISTRATE OFFICE. OR FROM MADADENI LIBRARY, TURN RIGHT TO ROAD INTERSECTION BETWEEN SECTION 2 AND 3, TURN LEFT TO
KWASBALI TAVERN (BETWEEN 2 AND 3), TURN LEFT METHODIST CHURCH, PROCEED TO SECTION 1 CLINIC, KHUZANI SHOPPING CENTRE, PROCEED
STRAIGHT TO BP GARAGE, AMAJUBA DISTRICT MUNICIPALITY OFFICE, IKHWEZI SECTION/POLICE STATION, TURN RIGHT AT ROBOT, TURN RIGHT TO INCAGANE ROAD INTERSECTION. TURN RIGHT AT THE ROBOT CROSSING INGAGANE RIVER TO MATUKUSA NEW TOWNSHIP AT KEYWAY MOTORS (MATUKUSA) ROBOT PROCEED STRAIGHT TO RAILWAY STATION KARBOCHEM. TURN LEFT ENTER ROAD N11 AND RIGHT INTO ALLEN STREET TO NEWCASTLE INTO ARBOR PARK TOWN HOUSES, PROCEED ON ALLEN STREET ENTER NEWCASTLE. TURN LEFT AT KIRKLAND STREET, TURN RIGHT AT VOORTREKKER STREET PROCEED ACROSS TERMINUS STREET ENTER APPROVED NEWCASTLE TAXI RANK. RETURN WITH THE SAME ROUTE TO MADADENI TOWNSHIP

12.18 2202BR2100F500057613 - MADADENI (HIGH SCHOOL) TO NEWCASTLE

2202BR2100F500057613 - MADADENI (HIGH SCHOOL) TO NEWCASTLE FROM MADADENI HIGH SCHOOL, TURN RIGHT AT EMATSHENI AMHLOPHE TO ENYOKENI SECTION 3, TURN LEFT VODACOM CONTAINERS TO BHEKUKUPHIWA RESTAURANT, LEFT AT EHASHINI STOP TO ST JOHN CHURCH, TURN RIGHT TOWARDS SHOPRITE CENTRE, RIGHT AT CLINIC NO.7, TO KWASBALI TAVERN, TURN LEFT AT METHODIST CHURCH, TO CLINIC NO.1 AT SECTION 1 TO SECTION1, TURN LEFT AT BP GARAGE, TO AMAJUBA MUNICIPALITY OFFICE, INTO IKHWEZI SECTION, TO MADADENI POLICE STATION, TURN RIGHT AT ROBOT, RIGHT AT INGAGANE INTERSECTION ROBOT, ENTER ROAD 0483 FROM UTRECHT, OSIZWENI TO NEWCASTLE, TURN RIGHT AT KEYWAY MOTORS TO EMABHODI, PROTECTION SERVICE TURN ENTER RIGHT ALLEN STREET AT KEYWAY MOTORS PROCEED STRAIGHT, INTO RAILWAY STATION, KARBOCHEM OFF-RAMP TURN LEFT ENTER N11, TURN RIGHT AT ALLEN STREET TO NEWCASTLE, PROCEED ON ALLEN STREET, TURN LEFT AT KIRKLAND STREET, TURN RIGHT AT VOORTREKKER STREET, PROCEED ACROSS TERMINUS STREET ENTER APPROVED NEWCASTLE TAXI RANK. RETURN WITH SAME ROUTE TO MADADENI TOWNSHIP

.ALTERNATE: ROUTE

STARTING POINT SAME AS ABOVE BUT AT KEYWAY MOTORS PROCEED STRAIGHT, TO RAILWAY STATION, TO KARBOCHEM OFF-RAMP, TURN LEFT ENTER N11, TURN RIGHT AT ALLEN STREET TO NEWCASTLE, PROCEED STRAIGHT INTO ARBOR PARK SUBURBS PROCEED ALONG TERMINUS STREET ENTER NEWCASTLE APPROVED TAXI RANK. RETURN SAME ROUTE TO MADADENI TOWNSHIP.

2202BR2100F50057615 - MADADENI TO NEWCASTLE (TEXTILE INDUSTRY)

2202BR2100F500057615 - MADADENI TO NEWCASTLE (TEXTILE INDUSTRY)

FROM ZENZELE SHOPPING CENTRE, TURN RIGHT AT MADADENI HOSPITAL, TURN LEFT AT THOKOZA SHOPPING CENTRE, TURN RIGHT AT SCHOOL

FOR DEAF, TURN LEFT CLINIC NO.5, SECTION5, VIA NTOBEKO L. P. SCHOOL, TURN LEFT OR RIGHT AMAJUBA COLLEGE, VIA MAGISTRATE OFFICE, VIA

POLICE STATION, TURN RIGHT TO INGAGANE INTERSECTION, TURN RIGHT AT THE ROBOT CROSSING INGAGANE RIVER, VIA MATUKUSA NEW

TOWNSHIP. AT KEWAY MOTORS (MATUKUSA) ROBOT TURN RIGHT AT INTERSECTION BETWEEN 5 AND 2 TOWARDS BEER WHOLESALE, TURN LEFT

AT ROBOT, PROCEED. TURN LEFT AT CLINIC 3 SECTION 3 VIA KWASIBALI TAVERN, TURN LEFT AT METHODIST, VIA SECTION I, VIA AMAJUBA DISTRICT

OFFICE, VIA KHUZANI SHOPPING CENTER, LEFT AT BP GARAGE, VIA MAGISTRATE VIA AMAJUBA DISTRICT, VIA IKHWEZI SECTION, TURN RIGHT AT

MADADENI POLICE STATION ROBOT, PROCEED STRAIGHT TURN RIGHT INTO P483 ROAD TO MATUKUSA NEW SETTLEMENT (PICK AND DROP)

PROCEED STRAIGHT, TURN AT KEWAY MOTORS INTO ASIPHEPHE ROAD PROCEED STRAIGHT ENTER ALBERT WESSELS DRIVE TO NEWCASTLE

TEXTILE INDUISTRIES OFFI OAD AND LOAD ALL ARQUIND TEXTILE INDUISTRIES OR BETLIEN WITH SAME ROLITE TO MADADENI APPROVED TAXI BANK TEXTILE INDUSTRIES OFFLOAD AND LOAD ALL AROUND TEXTILE INDUSTRIES OR RETURN WITH SAME ROUTE TO MADADENI APPROVED TAXI RANK. PROCEED TURN LEFT AT CLINIC 3 SECTION 3 VIA KWASBALI TAVERN, LEFT AT METHODIST, VIA SECTION 1, VIA AMAJUBA DISTRICT OFFICE, VIA KHUZANI SHOPPING CENTER, LEFT AT BP GARAGE VIA MAGISTRATES OFFICE VIA AMAJUBA DISTRICT VIA IKHWEZI SECTION, RIGHT AT MADADENI POLICE STATION ROBOT, PROCEED TO NEWCASTLE OR RETURN WITH SAME ROUTE TO APPROVED CHECKERS TAXI RANK.

12.20

2202BR2100F500057616 - MADADENI (KWAMSIMANGO) TO NEWCASTLE FROM BREWERY (SORGHUM BEER) TOWN MILES TAVERN (KWAMSIMANGO), TURN LEFT AT BREWERY, VIA ITHALA INDUSTRIAL SITE AT SECTION 6, TURN RIGHT ACROSS ROAD MOYOMUHLE TAXI RANK, TURN RIGHT AT KWADLAMINI CORNER HOUSE BETWEEN HOSPITAL AND SECTION 6, PROCEED STRAIGHT, TURN LEFT ZENZELE SHOPPING CENTER AT SECTION 5, PROCEED BETWEEN SECTION 5 AND MADADENI HOSPITAL. TURN RIGHT AT STHAIGHT, TURN LEFT ZENZELE SHOPPING CENTER AT SECTION 5, PROCEED BE IWEEN SECTIONS AND MADADENI HOSPITAL. TORIN RIGHT AT ROAD INTRESECTION SHORT HOMES. VIA CRIPPLE CENTRE VIA EDUCATION (OFFICE) ROAD BETWEEN SECTION 5 OPENING VELD, VIA AMAJUBA TECHNOLOGY CENTRE, LEFT ENTER ROAD FROM OLD KZT DEPOT, BEER WHOLESALER, VIA AMAJUBA COLLEGE, VIA MAGISTRATE OFFICE PROCEED STRAIGHT TO INGAGANE RIVER, VIA MATUKUSA NEW TOWNSHIP. AT KEWAY MOTORS (MATUKUSA) ROBOT PROCEED STRAIGHT VIA RAILWAY STATION, KARBOCHEM, TURN LEFT ENTER ROAD N11 AND RETURN RIGHT INTO ALLEN STREET TO NEWCASTLE, VIA ARBOR PARK TOWN HOUSES, PROCEED ON ALLEN STREET ENTER NEWCASTLE, TURN LEFT AT KIRKLAND STREET, TURN RIGHT AT VOORTREKKER STREET, PROCEED ACROSS TERMINUS ENTER APPROVED NEWCASTLE TAXI RANK. RETURN WITH SAME ROUTE TO MADADENI TOWNSHIP



LGKZNG12-2019-JUN

REGION: ALL

| 12.21 | 2202BR2202BR00057620 - MADADENI (JOBSTOWN / EMASONDEZA) TO MADADENI

FROM KWADANISA STOP JOBSTOWN, TURN RIGHT ON ROAD D1335, VIA ZUKA TRUST FARM, TURN LEFT JOBSTOWN SCHOOL AND ISIKHALISEZWE S. PRIMARY SCHOOL, PROCEED ACROSS THEKU RIVIA MASKRAAL PROCEED STRAIGHT, ENTER SECTION MADADENI, TURN RIGHT AT ISCOR HOSTEL, VIA ISCOR HOSTEL (INGQAY) HOSTEL), PROCEED STRAIGHT TURN LEFT AT EMATSHERI AMHLOPHE, TURN RIGHT AT CORNER HOUSE KWAMDLALOSE PROCEED STRAIGHT TURN LEFT SHOPRITE CHECKERS ENTER CHECKERS APPROVED TAXI RANK OFF-LOAD AND RETURN WITH SAME ROUTE TO MASONDEZA. ALTERNAVIVE ROUTE FROM KWAMDLALOSE CORNER HOUSE PROCEED STRAIGHT VIA CHECKERS SHOPPING CENTER, VIA SECTION 3 CLINIC, TURN RIGHT AT ROAD INTERSECTION PROCEED STRAIGHT VIA KWASIBALI TURN LEFT AT METHODIST CHURCH PROCEED STRAIGHT VIA SECTION 1 TAXI RANK VIA EKHUZANI, VIA EMBONGOLWENI, VIA BP GARAGE, VIA IKHWEZI SECTION, VIA MADADENI POLICE STATION AT THE ROBOT TURN LEFT PROCEED STRAIGHT ENTER MAGISTRATE AND WELFARE OFFICE PARKING AND LOAD / OFFLOAD. RETURN THE SAME ROUTE TO MADADENI CHECKERS.

12.22 | 2202BR2202BR00057621 - MADADENI TO MADADENI (SIBHASHA KILBARCHAN)

FROM NEWCASTLE TAXI RANK, TURN LEFT INTO TERMINUS STREET, TURN RIGHT AT VOORTREKKER STREET, TURN LEFT AT KIRKLAND STREET, AND TURN RIGHT AT ALLEN STREET.

ALTERNATIVE.

FROM NEWCASTLE TAXI RANK, TURN RIGHT AT TERMINUS STREET, TURN LEFT AT SUTHERLAND STREET, TURN LEFT AT HOSPITAL VIA PROVINCIAL HOSPITAL NEWCASTLE PRISON TURN RIGHT INTO ALLEN STREET, PROCEED TURN RIGHT INTON11 LADYSMITH ROAD, TURN RIGHT TO INDIAN VILLAGE RETURN SAME ROUTE ACROSS N11, LEFT INTO KILBARCHEN VILLAGE, TURN LEFT AT 4TH AVENUE RETURN SAME ROUTE TURN LEFT INTO INGAGANE ROAD, TURN LEFT TO KILBARCHEN GOLF CLUB RETURN SAME ROUTE TURN LEFT, AT BUTHELEZI STREET VIA OLD POWERSTATION. PROCEED STRAIGHT INTO INGAGANE TOWNSHIP TURN LEFT INTO INGAGANE CLUB INTO 3RD AVENUE AT INGAGANE TOWNSHIP OFFICE RETURN WITH SAME ROUTE TO MADADEN!

ALTERNATIVE

ROUTE FROM NEWCASTLE TAXI RANK PROCEED ACROSS TERMINUS STREET, TURN LEFT AT VOORTREKKER STREET, TURN RIGHT AT KIRKLAND STREET, PROCEED STRAIGHT TURN LEFT AT SUTHERLAND STREET VIA PICK N PAY SHOPPING CENTER VIA TECHNIKON SA. TURN LEFT AT HOSPITAL STREET PROCEED STRAIGHT TURN RIGHT ALLEN STREET VIA ARBOR PARK SUBURB, TURN LEFT ENTER N11 TURN RIGHT INTO P483 ROAD TO MADADENI, OSIZWENI AND UTRECHT, TURN RIGHT KARBOCHEM VIA KARBOCHEM PROCEED STRAIGHT VIA ROY POINT CEMETERY, PROCEED STRAIGHT ENTER VEZIBUHLE SETTLEMENT (KNOWN AS EMPONGPONGWENI) RETURN WITH THE SAME ROUTE TO NEWCASTLE APPROVED TAXI RANK. ALTERNATIVE TO ROUTE 11TURN RIGHT TO BALLANGEIGCH AND RETURN AND TURN LEFT TO VEZIBUHLE.

12.23 | 2202BR2202BS00057622 - MADADENI TO OSIZWEN

FROM MADADENI TO OSIZWENI TOWNSHIP FROM MAGISTRATE OFFICE, MADADENI TOWNSHIP, TURN LEFT ENTER ROAD BETWEEN SECTION 2 AND MUNICIPALITY OFFICES. TURN RIGHT AT BP GARAGE PROCEED STRAIGHT VIA IMBONGOLWENI CHURCH, VIA KHUZANI SHOPPING CENTRE VIA METHODIST CHURCH. SECTIONS 1 PROCEED STRAIGHT AT FOUR WAY STOP ON ROAD BETWEEN RIVERSIDE HOUSES AND SECTION 3 TURN RIGHT AT KWAMABOYA. VIA EHASHINI STOP. VIA ST HOHN CHURCH, TURN RIGHT AT CHECKERS SHOPPING CENTER VIA CLINIC SECTION 3, TURN LEFT AT CLINIC, AND PROCEED VIA MADADENI LIBRARY, VIA BEER WHOLESALE DEPORT, VIA MAZIBUYE TESTING STATION. PROCEED STRAIGHT, AT ZENZELE SHOPPING CENTER, TURN RIGHT AND TURN LEFT VIA MADADENI HOSPITAL ROAD BETWEEN SECTION 6 AND MADADENI HOSPITAL, TURN LEFT AT AMAZULU HIGH SCHOOL, TURN RIGHT AT ROAD INTERSECTION (ROAD BETWEEN SECTION 6 AND SECTIONT), VIA MADODA SHOPPING ENTERPRISE, TURN RIGHT AT MADADENI BREWERY VIA MOYOMUHLE TAXI RANK, TURN LEFT AT THE ROBOT ENTER ROAD TO OSIZWENI AND UTRECHT VIA NINE MILE STOP, VIA BLAAUBOSCH AREA, TURN RIGHT AT ENPANGENI, TURN LEFT ENTER OSIZWENI TOWNSHIP (SOUTH), PROCEED STRAIGHT VIA QHUBIMFUNDO S. P. SCHOOL AND VIA XOLANI HIGH SCHOOL. TURN RIGHT AT ROAD INTERSECTION VIA OSIZWENI BUSINESS ARE, VIA POST OFFICE (OSIZWENI) AND S.A.P.S. STATION, TURN LEFT PROCEED STRAIGHT, TURN RIGHT AT ROAD INTERSECTION VIA OSIZWENI BUSINESS ARE, VIA POST OFFICE (OSIZWENI) AND S.A.P.S. STATION, TURN LEFT PROCEED STRAIGHT TO TOP TANK, TURN LEFT KWAMBHOKO (SAND SUPPLY DEPORT) VIA LONG HOMES HOUSING, TURN RIGHT AT MATSHEKETSHENI SECTION, VIA KWA BOB SHOPPING CENTRE, AND MASKOPHASINI, TURN LEFT AT DEPOT. ON THE THIRD ROAD FROM KHUZANI SHOPPING CENTRE, TURN RIGHT VIA KWAMAKHANYA SHOPPING CENTER, TURN RIGHT AT KWA VILAKAZI CORNER HOUSE, VIA 5 STAR CENTRE AND FIRE STATION OSIZWENI, AND TURN RIGHT AT T.V. LIQUOR STORE. PROCEED STRAIGHT VIA KKAKALASPAN AREA (RURAL AREA) VIA MILLENNIUM CASH STORE. EMPOMPINI RETURN SAME ROUTE TO MADADENI TOWNSHIP.

12.24 2100F52202BQ00057623 - NEWCASTLE TO NEWCASTLE (IMPONDO/BAHLOKAZI)

FROM NEWCASTLE APPROVED TAXI RANK, TURN RIGHT AT TERMINUS STREET, TURN LEFT AT GURTHERLAND STREET, TURN RIGHT AT SCOTTS STREET, VIA PICK N PAY SHOPPING CENTRE, PROCEED STRAIGHT VIA CAPRICORNA HOTEL, ENTER BOUNDARY STREET AT LENOXTON TOWNSHIP, PROCEED VIA CALTEX GARAGE (PETROL), VIA RICHVIEW CIVIC HALL, VIA BABS SCRAP YARD, VIA NCANDU COMBINED SCHOOL, TURN LEFT AT CHEMSFORD ROAD, VIA FARMERS ASSOCIATION AUCTION SALE, TURN RIGHT TO ROAD D502 TO EKUSENI YOUTH DEVELOPMENT CENTRE, ENTER CHEMPSFORD ROAD, PROCEED STRAIGHT. AT CHEMPSFORD DAM, TURN RIGHT INTO ROAD R621 TO BAHLOKAZI HIGH SCHOOL. RETURN WITH THE SAME ROAD R621 FROM HAIGH SCHOOL VIA CHEMSFORD WATER WORKS. RETURN WITH THE SAME ROUTE FROM GIJIMA SCHOOL R621, TURN RIGHT AT CHELMSFORD DAM. RETURN WITH THE SAME ROUTE TO NEWCASTLE APPROVED TAXI RANK.

12.25 2202BR2100F500057624 - MADADENI TO NEWCASTLE

FROM P1 SECTION 7(P) PROCEED STRAIGHT TO KWAMAKHULUKHULU SUPERMARKET, TURN LEFT AT THE CORNER PROCEED STRAIGHT, TURN RIGHT ENGULUBENI OR KUSAKUSA ENTER M-SECTION 7, VIA EYAKHO SHOPPING COMPLEX PROCEED STRAIGHT VIA EKHAMDUZE STORE, TURN LEFT AT LOKOTHWAYO BRICK & TILE SUPPLY, TURN RIGHT AT EKHAMDUZELIQUOR STORE ENTER L SECTION PROCEED, STRAIGHT TURN RIGHT, AT INTERSECTION, ENTER ROAD BETWEEN SECTION 7 (LO AND SECTION 6, TURN LEFT PROCEED STRAIGHT, VIA AMAZULU HIGH SCHOOL, TURN LEFT AT EYETHU MOTORS SPARES, PROCEED STRAIGHT ON ROAD BETWEEN MADADENI HOSPITAL AND SECTION 6, TURN LEFT AT ZENZELE SHOPPING CENTRE ROAD BETWEEN SECTION 5 MADADENI HOSPITAL, PROCEED STRAIGHT TURN RIGHT ENTER ROAD SECTION 5 AND OPEN VELD, VIA CRIPPLE CENTRE, VIA CIRCUIT OFFICE, VIA AMAJUBA TECHNOLOGY CENTRE PROCEED STRAIGHT TURN LEFT, VIA AMAJUBA COLLEGE, VIA MAGISTRATES OFFICE, VIA MADADENI POLICE STATION PROCEED STRAIGHT ACROSS ROBOT, TURN RIGHT ON P483 ROAD, TO NEWCASTLE, VIA MATUKUSA NEW SETTLEMENT, TURN RIGHT KEYWAY ROBOT ENTER ASIPHEPHE ROAD PROCEED STRAIGHT ENTER ALBERT WESSELS DRIVE, VIA EMABHODINI PROCEED STRAIGHT VIA ENGINE GARAGE, PROCEED STRAIGHT ACROSS 4 WAY STOP TURN RIGHT AT ROBOT INTO FARADAY STREET, VIA KADBRO VEHICLE TESTING ENTER HARDWICK STREET, TURN OR PROCEED STRAIGHT, VIA VLAM CRESCENT TURN RIGHT AT HARDWICK STREET PROCEED STRAIGHT, TURN LEFT KIRGS HOTEL ENTER HARDWICK STREET PROCEED STRAIGHT, TURN LEFT ALLEN STREET PROCEED STRAIGHT, TERMINUS ENTER APPROVED NEWCASTLE TAXI RANK. RETURN SAME ROUTE TO P1 SECTION?

12.26 2100F58201I410057634 - NEWCASTLE TO PIET RETIEF

FROM NEWCASTLE TAXI RANK ENTER TERMINUS STREET, TURN RIGHT AT VOORTREKKER STREET, TURN LEFT INTO ALLEN STREET PROCEED STRAIGHT. TURN LEFT AT KIRKLAND STREET, TURN LEFT INTO ALLEN STREET PROCEED STRAIGHT, TURN LEFT NEAR RTI OFFICE ROAD PROCEED STRAIGHT TO CHARLESTOWN ENTER LANGS NEL STREET AT VOLKRUST PROCEED STRAIGHT, TURN RIGHT AT DE KOCK STREET INTO R543, PROCEED STRAIGHT TO VUKUZAKHE TOWN SHIP PROCEED ALONG R543 ENTER VAN REBECK STREET AT WAKKERSTROOM, TURN LEFT AT KRUGER STREET PROCEED STRAIGHT THROUGH WAKKERSTROOM ENTER R54 PROCEED STRAIGHT VIA DUIKERS DORP (MABLOLA)

12.27 2100F52207l010057635 - NEWCASTLE TO MONDLO

21005/220701005/2535 - NEWCASTLE 10 MODILO
FROM APPROVED TAXI RANK IN NEWCASTLE PROCEED STRAIGHT ACROSS TERMINUS STREET INTO VOORTREKKER STREET, TURN LEFT AT
KIRKLAND STREET, TURN RIGHT AT ALLEN STREET PROCEED STRAIGHT, VIA ARBOR PARK SUBURB. TURN LEFT ENTER N11 ROAD, TURN RIGHT
INTO P483 ROAD VIA OSIZWENI TO UTRECHT, TURN RIGHT AT UTRECHT ROAD INTERSECTION ENTER ROAD R34 ROAD. PROCEED STRAIGHT AT
BLOOD RIVER PROCEED STRAIGHT ACROSS R33 ROAD ENTER P54 ROAD TO NQUTHU, TURN LEFT AT KWAGRACE SHOPPING CENTRE PROCEED
STRAIGHT ON THAT ROAD ENTER MONDLO. TURN LEFT TO MONDLO TAXI RANK. RETURN SAME ROUTE TO NEWCASTLE.



LGKZNG12-2019-JUN

REGION: ALL

12.28 2100F52207GY10057636 - NEWCASTLE TO NQUTU

FROM APPROVES TAXI RANK IN NEWCASTLE PROCEED STRAIGHT ACROSS TERMINUS STREET INTO VOORTREKKER STREET, TURN LEFT AT KIRKLAND STREET, TURN RIGHT AT ALLEN STREET PROCEED STRAIGHT, VIA ARBOR PARK SUBURB, TURN LEFT ENTER N11 ROAD THEN TURN RIGHT INTO P483 ROAD VIA OSIZWENI ROAD TO UTRECHT, TURN RIGHT AT UTRECHT ROAD INTERSECTION ENTER R34 ROAD. PROCEED STRAIGHT AT BLOOD RIVER CROSSROAD PROCEED ACROSS R33 ROAD ENTER P54 ROAD TO NQUTHU APPROVED TAXI RANK DESTINATION, RETURN SAME ROUTE TO NEWCASTLE.

12.29 | 2202BQ2207J810057637 - NEWCASTLE TO PAULPIETERSBURG

12.30 | 2202BR7203BE10058246 - MADADENI TO QWAQWA

PROM NEWCASTLE TAXI RANK EXIT WITH VORTREKKER AND TURN LEFT 34 KIRKLAND STREET AND TURN LEFT TO 31 ALLEN STREET AND TURN LEFT TO MEMEL ROAD R34 AND TURN LEFT ON THE GRAVEL ROAD R722 AND TURN RIGHT R N5 AND TURN RIGHT TO MAPOI STREET AND LEFT TO QWAQWA TAXI RANK AND RETURN USING THE SAME ROUTE.

12.31 2202BQ2100HB10057641 - NEWCASTLE TO PONGOLA

FROM NEWCASTLE TAXI RANK PROCEED STRAIGHT ACROSS TERMINUS STREET TURN LEFT AT KIRKLAND STREET TURN RIGHT AT ALLEN STREET (MAIN STREET) PROCEED STRAIGHT TO ARBOR PARK SUBURB TURN LEFT ENTER N11 ROAD, PROCEED STRAIGHT TURN RIGHT INTO R483 TO OSIZWENI, UTRECHT TURN RIGHT AT UTRECHT ROAD INTERSECTION ENTER R34 ROAD PROCEED STRAIGHT TURN LEFT AT BLOODRIVER ROAD INTERSECTION ENTER R33 AND R34 PROCEED STRAIGHT TO STILWATER BP GARAGE TURN RIGHT AT CROSS ROAD BEFORE REACHING VRYHEID PROCEED ON R34 TO BHEKZULU TOWNSHIP ENTER R69 ROAD TO LOUWSBURG TURN LEFT AT ROAD INTERSECTION ENTER R66 ROAD TO MAGUDU, TURN LEFT ENTER N2 ROAD PROCEED STRAIGHT ENTER PONGOLA TAXI RANK RETURN SAME ROUTE TO NEWCASTLE.

12.32 | 2202BR2100F500057611 - MADADENI TO NEWCASTLE

FROM KWAHOFINA ECANAN SECTION NEW SETTLEMENT HOUSING AND THE RIVERSIDE PROCEED STRAIGHT ON ROAD BETWEEN SECTION 3 AND RIVERSIDE HOUSING AT FOUR WAY STOP PROCEED STRAIGHT VIA METHODIST CHURCH VIA SECTION 1 CLINIC AND TAXI RANK, TURN RIGHT AT SECTION 1 RANK PROCEED STRAIGHT, TURN LEFT AT KWAMAVUSO CORNER HOUSE PROCEED STRAIGHT, TURN LEFT AT LUTHERAN CHURCH PROCEED STRAIGHT, TURN RIGHT EMBONGOLWENI CHURCH, VIA BP GARAGE, VIA AMAJUBA DISTRICT OFFICE IKHWEZI SECTION AND VIA SAPS STATION MADADENI AT ROBOT, TURN RIGHT TO INGAGANE INTERSECTION, TURN RIGHT AT THE ROBOT CROSSING INGAGANE RIVER VIA RAILWAY STATION MATUKUSA NEW TOWNSHIP AT KEYWAY MOTORS (MATUKUSA) ROBOT PROCEED STRAIGHT VIA RAILWAY STATION KARBOCHEM, TURN LEFT ENTER ROAD N11 AND TURN RIGHT INTO ALLEN STREET TO NEWCASTLE, VIA ARBOR PARK TOWN HOUSES, PROCEED ON ALLEN STREET ENTER NEWCASTLE, TURN LEFT AT KIRKLAND STREET, TURN RIGHT AT VOORTREKKER STREET PROCEED STRAIGHT ACROSS TERMINUS STREET TAXI RANK. RETURN WITH THE SAME ROUTE TO MADADENI TOWNSHIP.

OR

TURN RIGHT AT KEYWAY MOTORS ROBOT INTO ALBERT WESSELS ROAD VIA EMABHODINI NEWCASTLE TEXTILE INDUSTRIES AND HEAVY ENGINEERING INDUSTRY. PROCEED STRAIGHT VIA ENGINE GARAGE. VIA FOUR WAY STOP PROCEED STRAIGHT, TURN RIGHT AT ROBOT VIA KARDBRO TESTING STATION, TURN RIGHT ENTER HARDWICK STREET, TURN LEFT AT KINGS HOTEL INTO HARDING STREET PROCEED STRAIGHT, TURN RIGHT AT BP GARAGE AND BRAD LOWS FURNISHERS, INTO ALLEN STREET PROCEED STRAIGHT, TURN LEFT AT KIRKLAND STREET, TURN RIGHT INTO VOORTREKKER STREET PROCEED STRAIGHT ACROSS TERMINUS STREET ENTER NEWCASTLE APPROVED TAXI RANK. RETURN WITH SAME ROUTE TO MADADEN! TOWNSHIP.



LGKZNG12-2019-JUN

REGION: ALL

Gazette Number: LGKZNG12-2019-JUN

Operating Licence Number: LGKZN0703000111

Application Number: APP0112465 1) 2) Applicant: ZP ZUMA 3) ID NO. 9308226063087 Association: BHEKISIZWE TAXI ASSOCIATION Existing Licence Holder: SR ZUMA 5) ID NO. 7504235339086

4) Applicant Address: PO BOX 1061 NKANDI A

KRANSKOP

3165

Existing Licence Holder Address: 6) PO BOX 227

Type of application: DECEASED TRANSFER AND NEW OPERATING 7) LICENCE

Vehicle Type: MINIBUS 1 X 15 (SEATED) + 0 (STANDING) 9) 10)

Region: UTHUNGULU 11)

12.1 2207EP2206Y410121267 - DOLWANE TO MELMOTH

PROM DOLWANE TAXI RANK, TURN LEFT TO JOIN P16/2, PICK UP AND SET DOWN PASSENGERS, GO AHEAD TILL Y-JUNCTION, WRITTEN QUDENI AND NQUTU, PICK UP AND SET DOWN PASSENGERS, TAKE THE RIGHT HAND TO JOIN P90, GO DOWN AND CROSS NSUZE BRIDGE, PICK UP AND SET DOWN PASSENGERS, GO AND PASS VULEKA, GO AHEAD AGAIN TILL STOP SIGN, TURN LEFT TO JOIN R68, GO ON AND CROSS MHLATHUZE BRIDGE, SET DOWN PASSENGERS, GO PASS KTAZA, STRAIGHT ON TILL STOP SIGN, TURN RIGHT TO JOIN R34, FROM ULUNDI, SET DOWN PASSENGERS, GO STRAIGHT TILL PASS GARAGE, TURN LEFT ON VICTORIA STREET, TURN LEFT AGAIN INTO MELMOTH TAXI RANK.

8)

2207EP1205GJ10121271 - NKANDLA TO JOHANNESBURG CBD FROM DOLWANE (NKANDLA) TAXI RANK TAKE P16/2 & P16/3 ROAD, TO R55, TURN LEFT TO R48, THEN LEFT TO R68 IN NQUTHU TO BLOOD RIVER STREET, INTO R34, UTRECHT CONTINUE TO STOP STREET, TURN RIGHT INTO R23 VOLKSRUST ROAD, INTO LAINGNEK STREET, TURN LEFT INTO 12.2

STREET, INIO 1934, ITHE CHI CONTINUE TO STOP STREET, TURN HIGHT INTO 123 VOLKSRUST HOAD, INTO LATININGHEN STREET, TO HIN LEFT IN TO JOUBERT STREET, RIGHT OR LOWBARD STREET, IN JOUBERT STREET, RIGHT ON LOMBARD STREET, LEFT TO R23, PASS ON KROGH STREET, IN STANDERTON, CONTINUE ON R23, PASS GREYLINGSTAD, BALFOUR, TURNING RIGHT INTO N3, CONTINUE LEFT INTO M2 WEST, SET DOWN PASSENGERS, RIGHT INTO MAIN REEF ROAD, TURNING LEFT ON THE SAME STREET, JOIN JOHN PAGE ROAD, INTO JEPPE STATION, TURN LEFT INTO COMMISSIONER STREET SET DOWN PASSENGERS, CONTINUE TURN RIGHT INTO VON WIELLIGH, SET DOWN PASSENGERS, CONTINUE TURN RIGHT INTO RISSIK STREET, SET DOWN PASSENGERS, CONTINUE TURN RIGHT INTO RISSIK STREET, SET DOWN PASSENGERS, CONTINUE TURN RIGHT INTO DE VILIERS STREET, SET DOWN PASSENGERS, CONTINUE INTO PARK CITY IN THE MUNICIPALITY OF

FROM PARK CITY ON THE DE VILLIERS, TURN LEFT INTO HARRISON STREET, CONTINUE TURN LEFT INTO MARKET STREET, CONTINUE TURN RIGHT INTO JOHN PAGE INTO MAIN REEF TURN INTO M2, CONTINUE LEFT INTO FREEWAY, CONTINUE SAME ROUTE AS ON THE FORWARD JOURNEY.

12.3 2207EP2207GY10121268 - DOLWANE TO NOUTU

220/EP220/GY10121288 - DOLWANE 1O NQUTU
FROM (NKANDLA) DOLWANE TAXI RANK, TURN LEFT TO JOIN P16/2, PICK UP SET DOWN GO ON THE Y-JUNCTION, WRITTEN QUDENI AND NQUTU,
TAKE THE LEFT HAND TO JOIN P16/3, PICK UP AND SET DOWN PASSENGERS, DRIVE ON TO PASS EKOMBE POLICE STATION AND HOSPITAL, PASS
QUDENI TAXI RANK, PASS MACHUWNINI CLINIC, UP TO SLUTSHANA PICK UP AND SET DOWN PASSENGERS, ON THE STOP SIGN TURN LEFT TO JOIN
R68, SET DOWN PASSENGERS AND GO STRAIGHT TO NQUTU, AT THE 4 WAY STOP, TURN RIGHT TO SET DOWN PASSENGERS, TURN LEFT TO NQUTU TAXI RANK AND RETURN THE SAME AS ABOVE.

12.4 2207EP2206YH10121270 - 8 DOLWANE TO ULUNDI

> FROM (NKANDLA) DOLWANE TAXI RANK, TURN LEFT TO JOIN P16/2, PICK UP AND SET DOWN PASSENGERS, GO ON TILL Y-JUNCTION WRITTEN QUDENI AND NQUTU, PICK UP AND SET DOWN PASSENGERS, TAKE THE RIGHT HAND TO JOIN P90, PICK UP AND SET DOWN PASSENGERS, GO DOWN TILL NSUZE BRIDGE, GO ON AND PASS VULEKA TILL STOP SIGN, SET DOWN PASSENGERS ONLY, TURN LEFT TO JOIN P50/3, DRIVE 1KM, TURN RIGHT TO JOIN R68, GO ON AND CROSS MHLATHUZE BRIDGE, SET DOWN PASS KATAZA, JUST AFTER KATAZA, TURN LEFT, GO STRAIGHT PASS MTHONJANENI LODGE TILL STOP SIGN, TURN LEFT TO JOIN R66, GO DOWN TURN RIGHT TILL UNDER RAILWAY BRIDGE, TURN RIGHT TO ULUNDI TAXI RANK AND NO RETURN TRIPS.

2207EP22068T10121256 - DOLWANE TO PIETERMARITZBURG 12.5

FROM (NKANDLA) DOLWANE TAXI RANK, TURN RIGHT ON P16/2, PICK UP AND SET DOWN, TO JOHNSON'S DRIFT UP TO KRANSKOP, PICK UP ON THE STOP SIGN , TURN RIGHT SET DOWN TO JOIN R74, GO (RESTRICTED FROM PICKING UP AND SETTING DOWN) PASS KRANSKOP, BEFORE GREYTOWN, TURN LEFT TO JOIN R33, GO AHEAD TO PASS MISAPH, AT THE STOP SIGN TURN LEFT TO JOIN R33 AND GREYTOWN ROAD, BHAMBATHA ROAD, JUST BEFORE ENTERING THE TOWN (PIETERMARITZBURG), TURN RIGHT TO MASUKWANE TAXI RANK AND NOT RETURN TRIP.

12.6

2207E-2200S10121237 - DOLWANE TO DODANA FROM (NKANDLA) DOLWANE TAXI RANK, TURN RIGHT O JOIN R16/2, DOWN TO JOHNSON'S DRIFT UP TO KRANSKOP, ON THE STOP SIGN TURN RIGHT TO JOIN R74, PASS KRANSKOP, DOWN TO STANGER, PASS STANGER AND KEEP LEFT TO JOIN N2 TO DURBAN, TURN LEFT TO JOIN VICTORY STREET, TURN LEFT TO JOIN MARKET STREET, TURN LEFT TO MARKET TAXI RANK AND RETURN

2207EP2207KA10121258 - DOLWANE TO KRANSKOP

FROM (NKANDLA) DOLWANE TAXI RANK, TURN RIGHT TO JOIN R16/2, PICK UP AND SET DOWN PASSENGERS TO JOHNSONS DRIFT, PICK UP AND SET DOWN PASSENGERS, CROSS THE TUGELA BRIDGE, GO UP AND PASS GCOTHOYI, PICK UP AND SET DOWN PASSENGERS, TILL TO KRANSKOP, AT THE STOP SIGN TURN RIGHT TO KRANSKOP TAXI RANK AND RETURN

12.8 2207EP2207EP00121259 - DOLWANE TO NKANDLA

FROM (NKANDLA) DOLWANE TAXI RANK, TURN LEFT TO JOIN PICK UP AND SET DOWN PASSENGERS P16/2, GO AHEAD TILL Y-JUNCTION, WRITTEN QUDENI AND NQUTU, TAKE THE RIGHT HAND, JOIN P90, PICK UP AND SET DOWN PASSENGERS, GO ON TILL NSUZE BRIDGE, NO PICK UP AND SET DOWN, CROSS IT GO ON AND PASS VULEKA ON THE TARRED ROAD TILL STOP SIGN, TURN RIGHT TO JOIN P50/3, GO STRAIGHT TO TOWN PASS POLICE STATION, TURN RIGHT TO NKANDLA TAXI RANK AND RETURN

12.9

2207EP22071T10121260 - DOLWANE TO ESHOWE
FROM (NKANDLA) DOLWANE TAXI RANK, TURN RIGHT TO JOIN P16/3, SET DOWN, PICK UP PASSENGERS, JUST BEFORE JOHNSONS DRIFT BRIDGE,
TURN LEFT TO JOIN P15, PICK UP AND SET DOWN PASSENGERS, GO AHEAD TILL NSUZE BRIDGE, PICK AND SET DOWN PASSENGERS, CROSS IT UP
TO LINDELA, AT THE STOP SIGN, SET DOWN PASSENGERS ONLY, RIGHT ON P15, GO AHEAD TILL STOP SIGN P50/2, TURN RIGHT, GO STRAIGHT AND
PASS GEORGE HOTEL AT ESHOWE, TAKE LEFT TO ESHOWE TAXI RANK AND RETURN.



LGKZNG12-2019-JUN

REGION: ALL

Application Number: APP0112469 1)

Applicant: RX NGUBANE 3) ID NO. 8408235469084 Association: NOT AVAILABLE

Gazette Number: LGKZNG12-2019-JUN 2)

Applicant Address: 4) P O BOX 7385 LANGE CENTER PIETERMARTZBURG KWA-ZULU NATAL

Existing Licence Holder: NOT APPLICABLE 5)

ID NO. NOT APPLICABLE

Existing Licence Holder Address: 6)

NOT APPLICABLE

Type of application: NEW OPERATING LICENCE 7)

Vehicle Type: OTHER 9)

Operating Licence Number: NOTAVAILABLE 1 X 0 (SEATED) 10)

Region: UMGUNGUNDLOVU 11)

12.1 KZPRERC2787524 - SCHOLARS AND THEIR PERSONAL EFFECTS: 440192 MBAMBO AREA TO ALSTON PRIMARY SCHOOL

440192 MBAMBO AREA TO ALSTON PRIMARY SCHOOL FROM MPUMUZA LOCATION AT MBAMBO AREA HOUSE NUMBER 440192 MY HOME WHERE I START. I TURN LEFT JOINING THE MAIN ROAD THEN GO STRAIGHT BEFORE HAMS TURN LEFT AT KOMKHULU, I PICK UP APHIWE ZONDI AT THE GATE SAME ROAD I ALSO PICK UP LULEKA & NQUBEKO ZONDI HOUSE NUMBER 390110 AT THE GATE, THEN MAKING U-TURN THEN I GO DOWN TO PICK UP LUYANDA MASOKA, LETHOKUHLE MAKHATHINI AND MELOKUHLE UAKFRATHINI I PICK THEM UP AT THE GATE, THEN CONTINUE SAME ROAD ALSO TO PICK UP SANDISWA NTOMBELA AT THE GATE HOUSE NUMBER 11198 AND THANDO MNCWABE AT THE GATE. THEN BACK TO THE MAIN ROAD CROSS AND TAKE LEFT TO JOIN PHAYIPHINI ROAD THOUSE NUMBER 11198 AND THANDO MNCWABE AT THE GATE. THEN BACK TO THE MAIN ROAD CROSS AND TAKE LEFT TO JOIN PHAYIPHINI ROAD THEN I GO STRAIGHT TO PICK UP MIGHTY, NOMPILO NKABINI, SIPHO AND SIMPHIWE SAME ROAD AT THEIR GATE. THEN I JOIN MORCOM ROAD IN PRESTBURY TO PICK UP ASANDA NGCOBO AND OLWETHU ZUMA AT THE GATES, THEN I PROCEED TO TOWN, THESE ARE KIDS SCHOOLS I HAVE PRESTBURY MAYORS WALK, WYKEM COLLEGE, CLAREDON PRIMARY SCHOOL, LITTLE AMBASSADORS COLLEGE AT LANGALIBALELE STREET, ALSTON AT GREYLING STREET, I DROP OF APHELELE, NOMPILO, MELO AND APHIWE AT PRESTBURY PRIMARY SCHOOL AT THE GATE MORCOM ROAD THEN I TURN TAKE VILLIERS ROAD TO DROP OFF LULEKA & NOUBEKO ZONDI & WYKEM COLLEGIAL SCHOOL AT THE SCHOOL GATE, SAME ROAD I DROP APHELE ZONDR IN CLAREDON AT THE GATE THEN I PROCEED STRAIGHT TO JOIN CHAPEL STREET IN TOWN, I DROP LETHOKUHLE MFEKA AT LITTLE AMBASSADORS COLLEGE AT THE GATE, THEN I GO STRAIGHT TO LANGALIBALELE STREET TO DROP SIPHO & SIMPHIWE AT TWINKLE STAR AT THE GATE THEN I TAKE LEFT TO PEIT RETIEF TO DROP OLWETHU, THANDO, ASANDA AND LUYANDA AT ALSTON PRIMARY SCHOOL AT THE GATE.

8)

SCHOOL AT THE GATE.
I START AT 06:00AM AND FINISH AT 07:30AM.
AFTERNOON I START PICK UP AT 1:30PM UP UNTIL 3:00 THEN I GO BACK USING THE SAME ROUTE AS I USE IN THE MORNING FINISH AT 16H00PM.



LGKZNG12-2019-JUN

REGION: ALL

1)	Application Number: APP0112471	2)	Gazette Number: LGKZNG12-2019-JUN
3)	Applicant: TJ NKOSI ID NO. 8111075209087 Association: OSIZWENI UTRECHT B.TAXI ASSOCIATION	4)	Applicant Address: PO. BOX 50284 OSIZWENI 2952
5)	Existing Licence Holder: MA NKOSI ID NO. 5606265723089	6)	Existing Licence Holder Address: P O BOX 50284 OSIZWENI KWAZULU-NATAL
7)	Type of application: DECEASED TRANSFER AND NEW OPERATING	8)	2952 Operating Licence Number: LGKZN0103000350
	LICENCE		4 V 0 40 (0EATER)
9) 11)	Vehicle Type: MINIBUS TAXI Region: AMAJUBA	10)	1 X 9-16 (SEATED) + 0 (STANDING)
12.1	2100F52100GN10047396 - NEWCASTLE TO NQUTHU		
12.1	FROM NEWCASTLE TAXI RANK LEFT KIRKLAND RIGHT ALLEN STREET LEFT RANK AND RETURN.	N11 RIG	HT MR483 RIGHT R34 ONTO NKANDE ROAD TO NQUTHU TAXI
12.2	2100F521004R10047398 - NEWCASTLE TO VRYHEID		
	FROM NEWCASTLE TAXI RANK, LEFT INTO KIRKLAND RIGHT ALLEN STREET RETURN.	LEFT M	R483 RIGHT R34 LEFT R33 LEFT TO R33 VRYHEID TAXI RANK AND
12.3	2100F52100H310047399 - NEWCASTLE TO DURBAN		
	FROM NEWCASTLE TAXI RANK, LEFT KIRKLAND, RIGHT ALLEN STREET, RIG RIGHT TO UMGENI ROAD DURBAN TAXI RANK AND RETURN.	HT N11,	LEFT N3, LEFT INTO ALICE STREET LEFT INTO ALBERT STREET
12.4	2202BQ2207BP10189241 - NEWCASTLE TO DUNDEE		
	FROM NEWCASTLE TAXI RANK, LEFT KIRKLAND, RIGHT ALLEN STREET, RIG	HT N11,	LEFT R621 LEFT R68 TO DUNDEE TAXI RANK AND RETURN
12.5	2100F521003Q10047401 - NEWCASTLE TO DUNDEE		
	FROM NEWCASTLE TAXI RANK, LEFT KIRKLAND RIGHT ALLEN STREET RIGH	IT N11 L	EFT R621 LEFT R68 TO DUNDEE TAXI RANK AND RETURN.
12.6	2100F521003Q10047402 - UTRECHT TO NEWCASTLE		
	FROM UTRECHT TAXI RANK INTO R34, INTO MR483, INTO N11, INTO ALLEN S RANK IN NEWCASTLE.	STREET,	RIGHT INTO VOORTREKKER STREET TO TERMINAS STREET TAXI
12.7	2202BS2100F600047408 - OSIZWENI TAXI RANK TO UTRECHT TAXI RANK		
	FROM OSIZWENI TAXI RANK, RIGHT INTO MR483, LEFT R34, RIGHT TO UTRE	CHT TA	XI RANK AND RETURN.
12.8	2100F62100F500047410 - DLANGALALA SHOPPING CENTRE TO NEWCASTLE	(TERMII	NUS STREET TAXI RANK)
	FROM DLANGALALA SHOPPING CENTRE, INVERNESS FARM, ONTO OSIZ9 S' TURN RIGHT INTO OSIZ2 STREET, TURN LEFT INTO P296 STREET, TURN LEF HARDWICK STREET, LEFT INTO HARDING STREET, RIGHT INTO ALLEN STRE TO TERMINUS STREET TAXI RANK NEWCASTLE AND RETURN.	T INTO	MR483, RIGHT INTO ALBERT WESSELS STREET, TURN RIGHT INTO
12.9	2100F62100F500047411 - MEMEZANI STORE TO NEWCASTLE (TERMINUS ST	REET TA	XI RANK)
	FROM MEMEZANI STORE, JOHNSTONE FARM, TURN RIGHT INTO MR483, TUI STREET, LEFT INTO HARDING STREET, RIGHT INTO ALLEN STREET, LEFT IN TERMINUS STREET TAXI RANK NEWCASTLE AND RETURN.		
12.10	2100F57100LX10047419 - OSIZWENI TO MADADENI		
	FROM OSIZWENI TOWNSHIP ALL UNITS TO MADADENI TOWNSHIP ALL SECT	IONS AI	ND RETURN.
12.11	2202BS2100F500047416 - OSIZWENI TAXI RANK OB1 TO NEWCASTLE (TERMI	NUS ST	REET TAXI RANK)
	FROM OSIZWENI TAXI RANK OB1 STREET, TURN LEFT INTO MR483, RIGHT IN HARDING STREET, RIGHT INTO ALLEN STREET, LEFT INTO KIRKLAND STREET TAXI RANK NEWCASTLE AND RETURN.		
12.12	2202BQ2207J810189248 - NEWCASTLE TO PAULPIETERSBURG		
	FROM NEWCASTLE TAXI RANK TURN LEFT INTO KIRKLAND THEN TURNS RI MR483 THEN TURN RIGHT INTO R34 THEN TURN LEFT INTO R33 THEN TURN		
12.13	2100F521004P10047400 - NEWCASTLE TO PIETERMARITZBURG		
	FROM NEWCASTLE TAXI RANK, LEFT KIRKLAND, RIGHT ALLEN STREET, RIG PIETERMARITZBURG TAXI RANK AND RETURN.	HT N11,	LEFT INTO N3 RIGHT INTO CHURCH STREET TO



1)	Application Number: APP0112472	2)	Gazette Number: LGKZNG12-2019-JUN
3)	Applicant: TJ NKOSI ID NO. 8111075209087 Association: OSIZWENI UTRECHT B.TAXI ASSOCIATION	4)	Applicant Address: P.O BOX 50284 OSIZWENI 2952
5)	Existing Licence Holder: MA NKOSI ID NO. 5606265723089	6)	Existing Licence Holder Address: P O BOX 50284 OSIZWENI KWAZULU-NATAL
			2952
7)	Type of application: DECEASED TRANSFER AND NEW OPERATING LICENCE	8)	Operating Licence Number: LGKZN0103000405
9) 11)	Vehicle Type: MINIBUS TAXI Region: AMAJUBA	10)	1 X 9-16 (SEATED) + 0 (STANDING)
<u> </u>	2100F52100F500047405 - NEWCASTLE (TERMINUS STREET) TO NEWCASTLE	/ALL EN	OTDEET TAVI DANIV
12.1	, ,	`	,
	FROM NEWCASTLE TAXI RANK, TERMINUS STREET, LEFT INTO KIRKLAND S TUGELA STREET (INCANDU PARK), RIGHT INTO HJ VAN ECK STREET, LEFT I DRAKENSBERG STREET, LEFT INTO VICTORIA ROAD, RIGHT INTO ALLEN ST	INTO AQ	UAMARINE STREET, RIGHT AMETHYST STREET, RIGHT
12.2	2100F62100F500047390 - KHUZANI TAXI RANK TO NEWCASTLE (TERMINUS S	TREET	ΓΑΧΙ RANK) ALTERNATIVE
	FROM KHUZANI TAXI RANK IN OSIZWENI OSIZ 7 STREET, TURN RIGHT INTO STREET, TURN LEFT INTO P296 STREET, TURN LEFT INTO MR483, TURN LE KIRKLAND STREET, RIGHT INTO VOORTREKKER STREET, RIGHT INTO TERM	FT INTO IINUS ST	N11 ROAD, TURN RIGHT INTO ALLEN STREET, TURN LEFT INTO FREET TAXI RANK NEWCASTLE AND RETURN.
12.3	2100F62100F500047391 - ENHLOKWENI SCHOOL TO NEWCASTLE (TERMINUS	SSTREE	T TAXI RANK)
	FROM ENHLOKWENI SCHOOL OA 1 STREET, TURN LEFT INTO OA 23 STREE LEFT INTO MR483, TURN RIGHT INTO ALBERT WESSELS STREET, RIGHT INT STREET, LEFT INTO KIRKLAND STREET, TURN RIGHT INTO VOORTREKKER S	Ó HARD	WICK STREET, LEFT INTO HARDING STREET, RIGHT INTO ALLEN
12.4	2100F62100F500047392 - OSIZWENI POST OFFICE TO NEWCASTLE (TERMINU	JS STRE	ET TAXI RANK)
	FROM OSIZWENI POST OFFICE OSIZ3 STREET, TURN RIGHT INTO OSIZ 2 ST LEFT INTO MR483, TURN LEFT INTO N11 ROAD, RIGHT INTO ALLEN STREET, TO TERMINUS STREET TAXI RANK NEWCASTLE AND RETURN		
12.5	2202BQ2207BP10189241 - NEWCASTLE TO DUNDEE		
	FROM NEWCASTLE TAXI RANK, LEFT KIRKLAND, RIGHT ALLEN STREET, RIG	HT N11,	LEFT R621 LEFT R68 TO DUNDEE TAXI RANK AND RETURN
12.6	2100F52100F500047403 - NEWCASTLE (TERMINUS STREET TAXI RANK) TO N	EWCAS ⁻	TLE (KIRKLAND STREET)
	FROM NEWCASTLE TAXI RANK TERMINUS STREET, LEFT KIRKLAND STREET WESSELS, RIGHT HARDWICK, LEFT ALLEN, LEFT KIRKLAND TO TAXI RANK.	Γ, RIGHT	ALLEN STREET, LEFT OAK STREET (ARBOR PARK), LEFT ALBERT
12.7	2100F52100F500047404 - NEWCASTLE TO NEWCASTLE (TERMINUS STREET	TAXI RA	NK)
	FROM NEWCASTLE TAXI RANK, RIGHT INTO SUTHERLAND STREET, RIGHT I DRIVE, LEFT BOUNDRY ROAD (LENNOXTON), RIGHT INTO LINK STREET, INT TERMINUS STREET TAXI RANK NEWCASTLE AND RETURN.		
12.8	2100F62100F500047417 - GROOTGELUK SCHOOL TO NEWCASTLE (TERMINU	S STRE	ET TAXI RANK)
	FROM GROOTGELUK SCHOOL, TURN LEFT ONTO P209 ROAD, ONTO P296 S STREET, LEFT INTO KIRKLAND STREET, RIGHT INTO VOORTREKKER STREE		
12.9	2100F62100F500047406 - MANZANA SCHOOL TO NEWCASTLE (TERMINUS ST	REET TA	AXI RANK)
	FROM MANZANA SCHOOL ONTO OSIZ 5, LEFT INTO MR483, RIGHT INTO ALB STREET, RIGHT INTO VOORTREKKER STREET TO TERMINUS STREET TAXI F		
12.10	2100F62100F500047407 - KOBANE SCHOOL TO NEWCASTLE (TERMINUS STR	REET TAX	KI RANK)
	FROM KABANE SCHOOL, BLAAUBOSCH ONTO P209, LEFT INTO P296, LEFT IN RIGHT INTO VOORTREKKER STREET TO TERMINUS STREET TAXI RANK NEV		
12.11	2202BS2100F600047408 - OSIZWENI TAXI RANK TO UTRECHT TAXI RANK		
	FROM OSIZWENI TAXI RANK, RIGHT INTO MR483, LEFT R34, RIGHT TO UTRE		
12.12	2100F62100F500047410 - DLANGALALA SHOPPING CENTRE TO NEWCASTLE	(TERMIN	NUS STREET TAXI RANK)
	FROM DLANGALALA SHOPPING CENTRE, INVERNESS FARM, ONTO OSIZ9 S' TURN RIGHT INTO OSIZ2 STREET, TURN LEFT INTO P296 STREET, TURN LEF HARDWICK STREET, LEFT INTO HARDING STREET, RIGHT INTO ALLEN STRE TO TERMINUS STREET TAXI RANK NEWCASTLE AND RETURN.	T INTO	MR483, RIGHT INTO ALBERT WESSELS STREET, TURN RIGHT INTO
12.13	2100F62100F500047411 - MEMEZANI STORE TO NEWCASTLE (TERMINUS ST	REET TA	XI RANK)
	FROM MEMEZANI STORE, JOHNSTONE FARM, TURN RIGHT INTO MR483, TU STREET, LEFT INTO HARDING STREET, RIGHT INTO ALLEN STREET, LEFT IN TERMINUS STREET TAXI RANK NEWCASTLE AND RETURN.		
12.14	2100F62100F500047412 - JAKALASPAN TO NEWCASTLE (TERMINUS STREET	TAXI RA	NK)
	FROM JAKALASPAN, ENYONINI CHURCH ALONG MR483, LEFT INTO N11 ROAVOORTREKKER STREET, RIGHT INTO TERMINUS STREET TAXI RANK NEWC		
			-



12.15	2202BS2100F500047413 - OSIZWENI POST OFFICE TO NEWCASTLE (TERMINUS STREET TAXI RANK) FROM OSIZWENI POST OFFICE ALONG OSIZ3 STREET, TURN LEFT INTO OB77 STREET, TURN RIGHT INTO OB2 STREET, TURN LEFT INTO OSIZ1
	STREET, TURN LEFT INTO OSIZ1 STREET, TURN LEFT INTO MR483, LEFT INTO N11, TURN RIGHT INTO ALLEN STREET, LEFT INTO KIRKLAND STREET, RIGHT INTO VOORTREKKER STREET TO TERMINUS STREET TAXI RANK NEWCASTLE AND RETURN.
12.16	2100F62100F500047414 - DICKS FARM (MR483) TO NEWCASTLE (TERMINUS STREET TAXI RANK)
	FROM DICKS FARM IN OSIZWENI ALONG MR483, TURN RIGHT INTO ALBERT WESSELS STREET, TURN RIGHT INTO HARDWICK STREET, TURN LEFT INTO HARDING STREET, RIGHT INTO ALLEN STREET, LEFT INTO KIRKLAND STREET, RIGHT INTO VOORTREKKER STREET, RIGHT INTO TERMINUS STREET TAXI RANK NEWCASTLE AND RETURN
12.17	2100F62100F500047415 - UMNDOZO VILLAGE (MR483) TO NEWCASTLE (TERMINUS STREET TAXI RANK)
	FROM UMNDOZO VILLAGE MR483, TURN LEFT INTO N11 ROAD RIGHT INTO ALLEN STREET, LEFT INTO KIRKLAND STREET, RIGHT INTO VOORTREKKER STREET, RIGHT INTO TERMINUS STREET TAXI RANK NEWCASTLE AND RETURN.
12.18	2202BS2100F600047418 - OSIZWENI TOP RANK P209 TO KWA-MDAKANE TAXI RANK
	FROM OSIZWENI TOP RANK P209 ROAD TO KWA-MDAKANE TAXI RANK AND RETURN.
12.19	2100F57100LX10047419 - OSIZWENI TO MADADENI
	FROM OSIZWENI TOWNSHIP ALL UNITS TO MADADENI TOWNSHIP ALL SECTIONS AND RETURN.
12.20	2202BS2100F500047420 - OSIZWENI TOP RANK P209 TO NEWCASTLE (TERMINUS STREET TAXI RANK)
. =.=0	FROM OSIZWENI TOP RANK P209, ONTO P296 STREET, TURN LEFT INTO MR483, LEFT INTO N11 ROAD, RIGHT INTO ALLEN STREET, INTO KIRKLAND STREET, RIGHT INTO VOORTREKKER STREET, RIGHT TO TERMINUS STREET TAXI RANK NEWCASTLE AND RETURN.
12.21	2202BS2100F500047421 - OSIZWENI HIGH SCHOOL OE27 TO NEWCASTLE (TERMINUS STREET TAXI RANK)
	FROM OSIZWENI HIGH SCHOOL OE27 STREET, TURN RIGHT INTO P209 ROAD, ONTO P296, TURN LEFT INTO MR483, TURN RIGHT INTO ALBERT WESSELS STREET, TURN RIGHT INTO HARDWICK STREET, LEFT INTO MURCHISON STREET, RIGHT INTO VOORTREKKER STREET TO TERMINUS STREET TAXI RANK NEWCASTLE AND RETURN.
12.22	2202BS2100F500047422 - OSIZWENI HIGH SCHOOL OE27 TO NEWCASTLE (TERMINUS STREET TAXI RANK)
	FROM OSIZWENI HIGH SCHOOL OE27 STREET, TURN RIGHT OE1 STREET, LEFT OSIZ5 STREET, TURN RIGHT INTO P209 ROAD, ONTO P296 STREET, TURN LEFT INTO MR483, RIGHT INTO ALBERT WESSELS STREET, TURN RIGHT INTO ALLEN STREET, LEFT INTO KIRKLAND STREET, RIGHT INTO VOORTREKKER STREET, RIGHT TO TERMINUS STREET TAXI RANK NEWCASTLE AND RETURN.
12.23	2202BS2202BQ00047423 - BOB SHOPPING CENTRE OSIZ8 TO NEWCASTLE (TERMINUS STREET TAXI RANK)
	FROM BOB SHOPPING CENTRE OSIZ8 STREET, TURN RIGHT OD17 STREET, TURN LEFT OSIZ9 STREET, LEFT INTO OD38 STREET, RIGHT INTO OSIZ8 STREET, LEFT OSIZ7 STREET, TURN RIGHT OSIZ5 STREET, TURN LEFT INTO MR483, LEFT INTO N11 ROAD, TURN RIGHT INTO ALLEN STREET, KIRKLAND STREET, RIGHT INTO VOORTREKKER STREET, TURN RIGHT TO TERMINUS STREET TAXI RANK NEWCASTLE AND RETURN.
12.24	2100F62100F500047424 - MAKHANYA TAXI RANK OA75 TO NEWCASTLE (TERMINUS STREET)
	FROM MAKHANYA TAXI RANK IN OSIZWENI ALONG OA75, TURN RIGHT INTO OSIZ3 STREET, TURN LEFT OSIZ1, TURN LEFT INTO MR483, TURN RIGHT INTO ALBERT WESSELS STREET, TURN RIGHT INTO HARDWICK STREET, LEFT INTO HARDING STREET, RIGHT INTO ALLEN STREET, LEFT INTO KIRKLAND STREET, RIGHT INTO VOORTREKKER STREET TO TERMINUS STREET TAXI RANK NEWCASTLE AND RETURN.
12.25	2202BS2100F500047416 - OSIZWENI TAXI RANK OB1 TO NEWCASTLE (TERMINUS STREET TAXI RANK)
	FROM OSIZWENI TAXI RANK OB1 STREET, TURN LEFT INTO MR483, RIGHT INTO ALBERT WESSELS STREET, RIGHT INTO HARDWICK, LEFT INTO HARDING STREET, RIGHT INTO ALLEN STREET, LEFT INTO KIRKLAND STREET, RIGHT INTO VOORTREKKER STREET, RIGHT INTO TERMINUS STREET TAXI RANK NEWCASTLE AND RETURN.
12.26	2100F62100F500047452 - MAKHANYA TAXI RANK TO NEWCASTLE (TERMINUS STREET TAXI RANK)
	FROM MAKHANYA TAXI RANK IN OSIZWENI ALONG OA75 STREET, TURN RIGHT INTO OA23 STREET, TURN RIGHT INTO OA1 STREET, TURN LEFT OSIZ3 STREET, TURN RIGHT INTO OB77 STREET, TURN RIGHT INTO OB25 STREET, TURN LEFT INTO OSIZ1 STREET, TURN LEFT INTO MR483, TURN RIGHT INTO ALBERT WESSELS STREET, TURN RIGHT INTO HARDWICK STREET, TURN LEFT INTO HARDING STREET, RIGHT INTO ALLEN STREET, LEFT INTO KIRKLAND STREET, RIGHT INTO VOORTREKKER STREET TO TERMINUS STREET TAXI RANK NEWCASTLE AND RETURN.
12.27	2100F62100F500047385 - RAMLAAN STORE TO NEWCASTLE (TERMINUS STREET TAXI RANK)
	FROM RAMLAAN STORE, MAFAHLAWANA VILLAGE ALONG P209 ROAD, ONTO P296 STREET, TURN LEFT INTO MR483, TURN RIGHT INTO ALBERT WESSELS STREET, RIGHT INTO HARDWICK STREET, LEFT INTO HARDING STREET, RIGHT INTO ALLEN STREET, LEFT INTO KIRKLAND STREET, RIGHT INTO VOORTREKKER STREET TO TERMINUS STREET TAXI RANK NEWCASTLE AND RETURN
12.28	2100F62100F500047386 - BOB SHOPPING CENTRE TO NEWCASTLE (TERMINUS STREET TAXI RANK)
	FROM BOB SHOPPING CENTRE IN OSIZWENI ALONG OSIZ8 STREET, INTO OSIZ10 STREET, TURN LEFT OSIZ9 STREET, ONTO OSIZ7 STREET, TURN RIGHT OSIZ5 STREET, TURN LEFT INTO MR483, TURN RIGHT INTO N11 STREET, TURN LEFT INTO ALBERT WESSELS STREET, RIGHT INTO ALLEN STREET, LEFT INTO KIRKLAND STREET, RIGHT INTO VOORTREKKER STREET, RIGHT INTO TERMINUS STREET TAXI RANK NEWCASTLE AND RETURN
12.29	2100F62100F500047387 - GOODHOPE SUPERMARKET TO NEWCASTLE (TERMINUS STREET TAXI RANK)
	FROM GOOD HOPE SUPERMARKET, BLAAUBOSCH BRS, TURN INTO BR1, TURN RIGHT INTO MR483, RIGHT INTO ALBERT WESSELS, TURN RIGHT INTO HARDWICK STREET, LEFT INTO HARDING STREET, INTO ALLEN STREET, INTO KIRKLAND, RIGHT INTO VOORTREKKER STREET, RIGHT TO TERMINUS STREET TAXI RANK NEWCASTLE AND RETURN
12.30	2100F62100F500047388 - BOB SHOPPING CENTRE TO NEWCASTLE (TERMINUS STREET TAXI RANK)
	FROM BOB SHOPPING CENTRE IN OSIZWENI OSIZ 8 STREET, TURN LEFT OC1 STREET, TURN RIGHT OSIZ 5 STREET, TURN LEFT INTO MR483, LEFT INTO N11 ROAD, TURN RIGHT INTO ALLEN STREET, TURN LEFT INTO KIRKLAND STREET, RIGHT INTO VOORTREKKER STREET, RIGHT INTO TERMINUS
12.31	STREET TAXI RANK NEWCASTLE AND RETURN. 2100F62100F500047389 - KHIZANI TAXI RANK TO NEWCASTLE (TERMINUS STREET TAXI RANK)
12.31	FROM KHIZANI TAXI RANK IN OSIZWENI OSIZ 5 STREET, TURN RIGHT INTO A O75 STREET, TURN RIGHT INTO OSIZ 3 STREET, TURN LEFT OSIZ 1 STREET, TURN LEFT INTO MR483, TURN RIGHT INTO ALBERT WESSELS STREET, TURN RIGHT INTO HARDWICK STREET, LEFT INTO HARDING STREET RIGHT INTO ALLEN STREET, TURN LEFT INTO KIRKLAND STREET, INTO VOORTREKKER STREET, RIGHT TO TERMINUS STREET TAXI RANK NEWCASTLE AND RETURN.



12.32	2202BQ2206LS10189243 - NEWCASTLE TO DURBAN
	FROM NEWCASTLE TAXI RANK TURN LEFT INTO KIRKLAND THEN TURNS RIGHT INTO ALLEN STREET THEN TURNS RIGHT INTO N11 THEN TURNS LEFT INTO N3 THEN TURNS LEFT INTO ALICE STREET THEN TURNS LEFT INTO ALBERT STREET THEN TURNS RIGHT INTO UMGENI ROAD DURBAN TAXI RANK AND RETURN.
12.33	2202BQ22076I10189247 - NEWCASTLE TO NONGOMA
	FROM NEWCASTLE TAXI RANK TURN LEFT INTO KIRKLAND THEN TURNS RIGHT INTO ALLEN STREET THEN TURNS LEFT INTO N11 THEN TURNS RIGHT INTO MR483 THEN TURNS RIGHT INTO R34 THEN TURNS LEFT INTO R33 THEN ONTO R69 THEN TURNS RIGHT INTO R618 TO NONGOMA TAXI RANK AND RETURN.
12.34	2202BQ2207J810189248 - NEWCASTLE TO PAULPIETERSBURG
	FROM NEWCASTLE TAXI RANK TURN LEFT INTO KIRKLAND THEN TURNS RIGHT INTO ALLEN THEN TURNS LEFT INTO N11 THEN TURN LEFT INTO MR483 THEN TURN RIGHT INTO R34 THEN TURN LEFT INTO R33 THEN TURN RIGHT INTO DUMBE TAXI RANK IN PAUL PIETERSBURG AND RETURN.
12.35	2202BQ2202BQ00189240 - UTRECHT TO NEWCASTLE
	FROM UTRECHT TAXI RANK INTO R34 THEN INTO MR483 THEN INTO N11 THEN INTO ALLEN STREET THEN RIGHT INTO VOORTREKKER STREET THEN TO TERMINAS STREET TAXI RANK IN NEWCASTLE.
12.36	2202BQ2207GY10189245 - NEWCASTLE TO NQUTHU
	FROM NEWCASTLE TAXI RANK TURN LEFT INTO KIRKLAND THEN TURNS RIGHT INTO ALLEN STREET THEN TURNS LEFT INTO N11 THEN TURNS RIGHT INTO MR483 THEN TURNS RIGHT INTO R34 ONTO NKANDE ROAD TO NQUTHU TAXI RANK AND RETURN.
12.37	2202BQ2207XJ10189246 - NEWCASTLE TO EMPANGENI
	FROM NEWCASTLE TAXI RANK, TURN LEFT INTO KIRKLAND STREET THEN TURN RIGHT INTO ALLEN STREET THEN TURN LEFT INTO N11 THEN TURN RIGHT INTO MR483 THEN TURN RIGHT INTO R34 THEN TO THE TAXI RANK IN EMPANGENI AND RETURN.
12.38	2100F521004P10047400 - NEWCASTLE TO PIETERMARITZBURG
	FROM NEWCASTLE TAXI RANK, LEFT KIRKLAND, RIGHT ALLEN STREET, RIGHT N11, LEFT INTO N3 RIGHT INTO CHURCH STREET TO PIETERMARITZBURG TAXI RANK AND RETURN.



12.2

GAZETTE

LGKZNG12-2019-JUN

REGION: ALL

1)	Application Number: APP0112473	2)	Gazette Number: LGKZNG12-2019-JUN
3)	Applicant: TJ NKOSI ID NO. 8111075209087 Association: OSIZWENI UTRECHT B.TAXI ASSOCIATION	4)	Applicant Address: PO. BOX 50284 OSIZWENI 2952
5)	Existing Licence Holder: MA NKOSI ID NO. 5606265723089	6)	Existing Licence Holder Address: P O BOX 50284 OSIZWENI KWAZULU-NATAL
			2952
7)	Type of application: DECEASED TRANSFER AND NEW OPERATING LICENCE	8)	Operating Licence Number: LGKZN0103

mber: LGKZN0103000003

1 X 9-16 (SEATED) + 0 (STANDING) Vehicle Type: MINIBUS TAXI 9) 10) Region: AMAJUBA 11)

2202BS2100F500047416 - OSIZWENI TAXI RANK OB1 TO NEWCASTLE (TERMINUS STREET TAXI RANK)

12.1 2100F52100NE10047395 - NEWCASTLE TO EMPANGENI FROM NEWCASTLE TAXI RANK TURN LEFT INTO KIRKLAND STREET, TURN RIGHT INTO ALLEN STREET, TURN LEFT INTO N11, TURN RIGHT INTO MR483, TURN RIGHT INTO R34, INTO THE TAXI RANK IN EMPANGENI AND RETURN.

FROM OSIZWENI TAXI RANK OB1 STREET, TURN LEFT INTO MR483, RIGHT INTO ALBERT WESSELS STREET, RIGHT INTO HARDWICK, LEFT INTO HARDING STREET, RIGHT INTO ALLEN STREET, LEFT INTO KIRKLAND STREET, RIGHT INTO VOORTREKKER STREET, RIGHT INTO TERMINUS STREET



LGKZNG12-2019-JUN REGION: ALL

1)	Application Number: APP0112474	2)	Gazette Number: LGKZNG12-2019-JUN	
	Applicant: TJ NKOSI ID NO. 8111075209087 Association: OSIZWENI UTRECHT B.TAXI ASSOCIATION	4)	Applicant Address: P.O BOX 50284 OSIZWENI 2952	
5)	Existing Licence Holder: MA NKOSI ID NO. 5606265723089	6)	Existing Licence Holder Address: P O BOX 50284 OSIZWENI KWAZULU-NATAL	
			2952	
	Type of application: DECEASED TRANSFER AND NEW OPERATING LICENCE	8)	Operating Licence Number: LGKZN0103000349	
9)	Vehicle Type: MINIBUS TAXI	10)	1 X 9-16 (SEATED) + 0 (STANDING)	
11)	Region: AMAJUBA			
12.1	2100F521005B10047394 - NEWCASTLE TO NONGOMA			
	FROM NEWCASTLE TAXI RANK, LEFT KIRKLAND, RIGHT ALLEN STREET, LEF NONGOMA TAXI RANK AND RETURN.	T N11, I	RIGHT MR483, RIGHT R34 LEFT R33 ONTO R69 RIGHT INTO R618 TO	
12.2	2100F52100NE10047395 - NEWCASTLE TO EMPANGENI			
	FROM NEWCASTLE TAXI RANK TURN LEFT INTO KIRKLAND STREET, TURN F MR483, TURN RIGHT INTO R34, INTO THE TAXI RANK IN EMPANGENI AND RE		ITO ALLEN STREET, TURN LEFT INTO N11, TURN RIGHT INTO	
12.3	2100F52100GN10047396 - NEWCASTLE TO NQUTHU			
	FROM NEWCASTLE TAXI RANK LEFT KIRKLAND RIGHT ALLEN STREET LEFT RANK AND RETURN.	N11 RIC	SHT MR483 RIGHT R34 ONTO NKANDE ROAD TO NQUTHU TAXI	
12.4	2100F52100M110047397 - NEWCASTLE TO DUMBE			
	FROM NEWCASTLE TAXI RANK, LEFT KIRKLAND RIGHT ALLEN LEFT N11 LEF PAULPIETERSBURG AND RETURN.	T MR48	3 RIGHT R34 LEFT R33 RIGHT DUMBE TAXI RANK IN	
12.5	2100F521004R10047398 - NEWCASTLE TO VRYHEID			
	FROM NEWCASTLE TAXI RANK, LEFT INTO KIRKLAND RIGHT ALLEN STREET RETURN.	LEFT N	R483 RIGHT R34 LEFT R33 LEFT TO R33 VRYHEID TAXI RANK AND	
12.6	2100F52100H310047399 - NEWCASTLE TO DURBAN			
	FROM NEWCASTLE TAXI RANK, LEFT KIRKLAND, RIGHT ALLEN STREET, RIGHT N11, LEFT N3, LEFT INTO ALICE STREET LEFT INTO ALBERT STREET RIGHT TO UMGENI ROAD DURBAN TAXI RANK AND RETURN.			
12.7	2202BQ2207BP10189241 - NEWCASTLE TO DUNDEE			
	FROM NEWCASTLE TAXI RANK, LEFT KIRKLAND, RIGHT ALLEN STREET, RIG	HT N11	LEFT R621 LEFT R68 TO DUNDEE TAXI RANK AND RETURN	
12.8	2100F521003Q10047401 - NEWCASTLE TO DUNDEE			
	FROM NEWCASTLE TAXI RANK, LEFT KIRKLAND RIGHT ALLEN STREET RIGH	IT N11 L	EFT R621 LEFT R68 TO DUNDEE TAXI RANK AND RETURN.	
12.9	2202BS2100F600047408 - OSIZWENI TAXI RANK TO UTRECHT TAXI RANK			
	FROM OSIZWENI TAXI RANK, RIGHT INTO MR483, LEFT R34, RIGHT TO UTRE	CHT TA	XI RANK AND RETURN.	
12.10	2100F62100F500047410 - DLANGALALA SHOPPING CENTRE TO NEWCASTLE	(TERMI	NUS STREET TAXI RANK)	
	FROM DLANGALALA SHOPPING CENTRE, INVERNESS FARM, ONTO OSIZ9 STREET, TURN LEFT INTO OD38 STREET, TURN LEFT INTO OSIZ5 STREET, TURN RIGHT INTO OSIZ2 STREET, TURN LEFT INTO P296 STREET, TURN LEFT INTO MR483, RIGHT INTO ALBERT WESSELS STREET, TURN RIGHT INTO HARDWICK STREET, LEFT INTO HARDWICK STREET, RIGHT INTO ALLEN STREET, LEFT INTO KIRKLAND STREET, RIGHT INTO VOORTREKKER STREET TO TERMINUS STREET TAXI RANK NEWCASTLE AND RETURN.			
12.11	2100F62100F500047411 - MEMEZANI STORE TO NEWCASTLE (TERMINUS STI	REET TA	XI RANK)	
	FROM MEMEZANI STORE, JOHNSTONE FARM, TURN RIGHT INTO MR483, TU STREET, LEFT INTO HARDING STREET, RIGHT INTO ALLEN STREET, LEFT IN TERMINUS STREET TAXI RANK NEWCASTLE AND RETURN.			
12.12	2100F57100LX10047419 - OSIZWENI TO MADADENI			
	FROM OSIZWENI TOWNSHIP ALL UNITS TO MADADENI TOWNSHIP ALL SECT	TIONS A	ND RETURN.	
12.13	2100F521004P10047400 - NEWCASTLE TO PIETERMARITZBURG			
	FROM NEWCASTLE TAXI RANK, LEFT KIRKLAND, RIGHT ALLEN STREET, RIG PIETERMARITZBURG TAXI RANK AND RETURN.	iHT N11	LEFT INTO N3 RIGHT INTO CHURCH STREET TO	
	<u> </u>			



LGKZNG12-2019-JUN

REGION: ALL

1)	Application Number: APP0112475	2)	Gazette Number: LGKZNG12-2019-JUN
3)	Applicant: TJ NKOSI ID NO. 8111075209087	4)	Applicant Address: PO. BOX 50284
	Association: OSIZWENI UTRECHT B.TAXI ASSOCIATION		OSIZWENI
	Frishing Linear Helder, ME KILLIMAL O		2952
5)	Existing Licence Holder: ME KHUMALO ID NO. 5409145584080	6)	Existing Licence Holder Address: PO BOX 10233
			NEWCASTLE 8046
7)	Type of application: NORMAL TRANSFER	8)	2940 Operating Licence Number: LGKZN0103000256
9)	Vehicle Type: MINIBUS	10)	1 X 15 (SEATED) + 0 (STANDING)
11)	Region: AMAJUBA	10)	. 7. 16 (62.1123) 1. 6 (6.7) 1.13
12.1	2100F521005B10047394 - NEWCASTLE TO NONGOMA		
	FROM NEWCASTLE TAXI RANK, LEFT KIRKLAND, RIGHT ALLEN STREET, L	FFT N11	RIGHT MB483 RIGHT R34 I FET R33 ONTO R69 RIGHT INTO R618 TO
	NONGOMA TAXI RANK AND RETURN.		
12.2	2100F52100NE10047395 - NEWCASTLE TO EMPANGENI		
	FROM NEWCASTLE TAXI RANK TURN LEFT INTO KIRKLAND STREET, TURI MR483, TURN RIGHT INTO R34, INTO THE TAXI RANK IN EMPANGENI AND		NTO ALLEN STREET, TURN LEFT INTO N11, TURN RIGHT INTO
12.3	2100F52100GN10047396 - NEWCASTLE TO NQUTHU		
	FROM NEWCASTLE TAXI RANK LEFT KIRKLAND RIGHT ALLEN STREET LEIRANK AND RETURN.	FT N11 RI	GHT MR483 RIGHT R34 ONTO NKANDE ROAD TO NQUTHU TAXI
12.4	2100F52100M110047397 - NEWCASTLE TO DUMBE		
	FROM NEWCASTLE TAXI RANK, LEFT KIRKLAND RIGHT ALLEN LEFT N11 L PAULPIETERSBURG AND RETURN.	EFT MR48	3 RIGHT R34 LEFT R33 RIGHT DUMBE TAXI RANK IN
12.5	2100F521004R10047398 - NEWCASTLE TO VRYHEID		
	FROM NEWCASTLE TAXI RANK, LEFT INTO KIRKLAND RIGHT ALLEN STRERETURN.	ET LEFT N	IR483 RIGHT R34 LEFT R33 LEFT TO R33 VRYHEID TAXI RANK AND
12.6	2100F52100H310047399 - NEWCASTLE TO DURBAN		
	FROM NEWCASTLE TAXI RANK, LEFT KIRKLAND, RIGHT ALLEN STREET, FRIGHT TO UMGENI ROAD DURBAN TAXI RANK AND RETURN.	RIGHT N11	LEFT N3, LEFT INTO ALICE STREET LEFT INTO ALBERT STREET
12.7	2202BQ2207BP10189241 - NEWCASTLE TO DUNDEE		
	FROM NEWCASTLE TAXI RANK, LEFT KIRKLAND, RIGHT ALLEN STREET, RIGHT N11, LEFT R621 LEFT R68 TO DUNDEE TAXI RANK AND RETURN		
12.8	2100F521003Q10047401 - NEWCASTLE TO DUNDEE		
	FROM NEWCASTLE TAXI RANK, LEFT KIRKLAND RIGHT ALLEN STREET RI	GHT N11 I	EFT R621 LEFT R68 TO DUNDEE TAXI RANK AND RETURN.
12.9	2100F521003Q10047402 - UTRECHT TO NEWCASTLE		
	FROM UTRECHT TAXI RANK INTO R34, INTO MR483, INTO N11, INTO ALLEI RANK IN NEWCASTLE.	N STREET	RIGHT INTO VOORTREKKER STREET TO TERMINAS STREET TAXI
12.10	2202BS2100F600047408 - OSIZWENI TAXI RANK TO UTRECHT TAXI RANK		
	FROM OSIZWENI TAXI RANK, RIGHT INTO MR483, LEFT R34, RIGHT TO UT	RECHT TA	XI RANK AND RETURN.
12.11	2100F62100F500047411 - MEMEZANI STORE TO NEWCASTLE (TERMINUS S	STREET T	AXI RANK)
	FROM MEMEZANI STORE, JOHNSTONE FARM, TURN RIGHT INTO MR483, STREET, LEFT INTO HARDING STREET, RIGHT INTO ALLEN STREET, LEFT TERMINUS STREET TAXI RANK NEWCASTLE AND RETURN.	TURN RIG INTO KIR	HT INTO ALBERT WESSELS STREET, RIGHT INTO HARDWICK KLAND STREET, RIGHT INTO VOORTREKKER STREET, RIGHT INTO
12.12	2202BS2100F600047418 - OSIZWENI TOP RANK P209 TO KWA-MDAKANE T.	AXI RANK	
	FROM OSIZWENI TOP RANK P209 ROAD TO KWA-MDAKANE TAXI RANK AN	ND RETUR	N.
12.13	2100F57100LX10047419 - OSIZWENI TO MADADENI		
	FROM OSIZWENI TOWNSHIP ALL UNITS TO MADADENI TOWNSHIP ALL SE	CTIONS A	ND RETURN.
12.14	2202BQ2206LS10189243 - NEWCASTLE TO DURBAN		
	FROM NEWCASTLE TAXI RANK TURN LEFT INTO KIRKLAND THEN TURNS LEFT INTO N3 THEN TURNS LEFT INTO ALICE STREET THEN TURNS LEFT TAXI RANK AND RETURN.		
12.15	2202BQ22076I10189247 - NEWCASTLE TO NONGOMA		
	FROM NEWCASTLE TAXI RANK TURN LEFT INTO KIRKLAND THEN TURNS RIGHT INTO MR483 THEN TURNS RIGHT INTO R34 THEN TURNS LEFT INT		
12.16	RANK AND RETURN. 2202BQ2207J810189248 - NEWCASTLE TO PAULPIETERSBURG		
	FROM NEWCASTLE TAXI RANK TURN LEFT INTO KIRKLAND THEN TURNS MR483 THEN TURN RIGHT INTO R34 THEN TURN LEFT INTO R33 THEN TU		
12.17	2202BQ2202BQ00189240 - UTRECHT TO NEWCASTLE		
	FROM UTRECHT TAXI RANK INTO R34 THEN INTO MR483 THEN INTO N11 TO TERMINAS STREET TAXI RANK IN NEWCASTLE.	THEN INTO	O ALLEN STREET THEN RIGHT INTO VOORTREKKER STREET THEN
	•		



LGKZNG12-2019-JUN REGION: ALL

12.18 | 2202BQ2207GY10189245 - NEWCASTLE TO NQUTHU

FROM NEWCASTLE TAXI RANK TURN LEFT INTO KIRKLAND THEN TURNS RIGHT INTO ALLEN STREET THEN TURNS LEFT INTO N11 THEN TURNS RIGHT INTO MR483 THEN TURNS RIGHT INTO R34 ONTO NKANDE ROAD TO NQUTHU TAXI RANK AND RETURN.

12.19 2202BQ2207XJ10189246 - NEWCASTLE TO EMPANGENI

FROM NEWCASTLE TAXI RANK, TURN LEFT INTO KIRKLAND STREET THEN TURN RIGHT INTO ALLEN STREET THEN TURN LEFT INTO N11 THEN TURN RIGHT INTO MR483 THEN TURN RIGHT INTO R34 THEN TO THE TAXI RANK IN EMPANGENI AND RETURN.



LGKZNG12-2019-JUN

REGION: ALL

	1 TOVITICE OF ITWAZUIG-ITALIA				
1)	Application Number: APP0112476	2)	Gazette Number: LGKZNG12-2019-JUN		
3)	Applicant: TJ NKOSI ID NO. 8111075209087 Association: OSIZWENI UTRECHT B.TAXI ASSOCIATION	4)	Applicant Address: P.O BOX 50284 OSIZWENI		
5)	Existing Licence Holder: MA NKOSI ID NO. 5606265723089	6)	2953 Existing Licence Holder Address: P O BOX 50284 OSIZWENI KWAZULU-NATAL		
			2952		
7)	Type of application: DECEASED TRANSFER	8)	Operating Licence Number: LGKZN0103000351		
9)	Vehicle Type: MINIBUS	10)	1 X 15 (SEATED) + 0 (STANDING)		
11)	Region: AMAJUBA				
12.1	2100F521005B10047394 - NEWCASTLE TO NONGOMA				
	FROM NEWCASTLE TAXI RANK, LEFT KIRKLAND, RIGHT ALLEN STREE NONGOMA TAXI RANK AND RETURN.	T, LEFT N11,	RIGHT MR483, RIGHT R34 LEFT R33 ONTO R69 RIGHT INTO R618 TO		
12.2	2100F52100NE10047395 - NEWCASTLE TO EMPANGENI				
	FROM NEWCASTLE TAXI RANK TURN LEFT INTO KIRKLAND STREET, T MR483, TURN RIGHT INTO R34, INTO THE TAXI RANK IN EMPANGENI A		NTO ALLEN STREET, TURN LEFT INTO N11, TURN RIGHT INTO		
12.3	2100F52100GN10047396 - NEWCASTLE TO NQUTHU				
	FROM NEWCASTLE TAXI RANK LEFT KIRKLAND RIGHT ALLEN STREET RANK AND RETURN.	LEFT N11 RIG	GHT MR483 RIGHT R34 ONTO NKANDE ROAD TO NQUTHU TAXI		
12.4	2100F52100M110047397 - NEWCASTLE TO DUMBE				
	FROM NEWCASTLE TAXI RANK, LEFT KIRKLAND RIGHT ALLEN LEFT N PAULPIETERSBURG AND RETURN.	11 LEFT MR48	33 RIGHT R34 LEFT R33 RIGHT DUMBE TAXI RANK IN		
12.5	2100F52100H310047399 - NEWCASTLE TO DURBAN				
	FROM NEWCASTLE TAXI RANK, LEFT KIRKLAND, RIGHT ALLEN STREE RIGHT TO UMGENI ROAD DURBAN TAXI RANK AND RETURN.	T, RIGHT N11	, LEFT N3, LEFT INTO ALICE STREET LEFT INTO ALBERT STREET		
12.6	2202BQ2207BP10189241 - NEWCASTLE TO DUNDEE				
	FROM NEWCASTLE TAXI RANK, LEFT KIRKLAND, RIGHT ALLEN STREE	T, RIGHT N11	, LEFT R621 LEFT R68 TO DUNDEE TAXI RANK AND RETURN		
12.7	2202BS2100F600047408 - OSIZWENI TAXI RANK TO UTRECHT TAXI RAN	ΝK			
	FROM OSIZWENI TAXI RANK, RIGHT INTO MR483, LEFT R34, RIGHT TO	UTRECHT TA	XXI RANK AND RETURN.		
12.8	2202BS2100F600047418 - OSIZWENI TOP RANK P209 TO KWA-MDAKANE TAXI RANK				
	FROM OSIZWENI TOP RANK P209 ROAD TO KWA-MDAKANE TAXI RANK	K AND RETUR	N.		
12.9	2100F57100LX10047419 - OSIZWENI TO MADADENI				
	FROM OSIZWENI TOWNSHIP ALL UNITS TO MADADENI TOWNSHIP ALL	SECTIONS A	ND RETURN.		
12.10	2202BS2100F500047416 - OSIZWENI TAXI RANK OB1 TO NEWCASTLE (TERMINUS ST	FREET TAXI RANK)		
	FROM OSIZWENI TAXI RANK OB1 STREET, TURN LEFT INTO MR483, RI HARDING STREET, RIGHT INTO ALLEN STREET, LEFT INTO KIRKLAND TAXI RANK NEWCASTLE AND RETURN.				
12.11	2202BQ2202BQ00189240 - UTRECHT TO NEWCASTLE				
	FROM UTRECHT TAXI RANK INTO R34 THEN INTO MR483 THEN INTO N TO TERMINAS STREET TAXI RANK IN NEWCASTLE.	I11 THEN INTO	O ALLEN STREET THEN RIGHT INTO VOORTREKKER STREET THEN		
12.12	2100F521004P10047400 - NEWCASTLE TO PIETERMARITZBURG				

FROM NEWCASTLE TAXI RANK, LEFT KIRKLAND, RIGHT ALLEN STREET, RIGHT N11, LEFT INTO N3 RIGHT INTO CHURCH STREET TO PIETERMARITZBURG TAXI RANK AND RETURN.



LGKZNG12-2019-JUN

REGION: ALL

	Province of Kwazufu-Natai		
1)	Application Number: APP0112477	2)	Gazette Number: LGKZNG12-2019-JUN
3)	Applicant: DM KUBEKA ID NO. 5010130386083 Association: MADADENI TAXI OWNERS ASSOCIATION	4)	Applicant Address: P.O BOX 141039 MADADENI 2951
5)	Existing Licence Holder: MS KUBEKA ID NO. 4401105303081	6)	Existing Licence Holder Address: P O BOX 14139 MADADENI KWA-ZULU NATAL 2951
7)	Type of application: DECEASED TRANSFER	8)	Operating Licence Number: LGKZN0103000121
9)	Vehicle Type: MINIBUS	10)	1 X 15 (SEATED) + 0 (STANDING)
11)	Region: AMAJUBA		
12.1	2100F582026010057648 - NEWCASTLE TO ERMELO		
	FROM NEWCASTLE TAXI RANK EXIT WITH VOLKTREKKER STREET AND AND TURN LEFT TO JOIN N11 ROAD TO VOLKRUST ENTER TO VOLKRUS ERMELO WITH KIRK STREET AND TURN RIGHT TO JOUBERT STREET AN APPROVED ERMELO TAXI RANK AND RETURN USING THE SAME ROUTE	ST WITH LAIN ND TURN LEF	IGSNEK STREET AREMESFORT ENTER WITH N11 ROAD TO
12.2	2100F58201l410057649 - NEWCASTLE TO PIET RETIET		
	FROM NEWCASTLE TAXI RANK EXIT WITH VOLKTREKKER STREET AND AND TURN LEFT VOLKRUST ROAD N11 ROAD TO VOLKRUST WITH LAING AMABOLA ENTER WITH R543 TO PIET RETIEF ENTER WITH KRUGER STREET AND TURN LEFT WITH MARK STREET ENTER INTO APPROVED TO	SSNEK STRE REET AND TU	ET AND TURN RIGHT TO ROAD R543 TO WAKKERSTROOM TO JRN WITH WEST END STREET AND TURN LEFT WITH BRAND
12.3	2100F58100MX10057650 - NEWCASTLE TO WITBANK		
	FROM NEWCASTLE TAXI RANK EXIT WITH VOLTREKKER STREET AND TU ENTER VOLKRUST WITH LAINGSNEK STREET TO AMESFOORT N11 ENTE R39 TO MARGEZON ENTER WITH R39 TURN RIGHT TO R17 TURN LEFT TI CLER STREET TURN LEFT WITH R545 TURN LEFT TO PROVINCIAL ROAD VOLKTREKER STREET TURN LEFT TO EADIE STREET IN WITBANK TO AP	ER WITH SCH O R39 TO BE) TO WITBAN	HEOING STREET TURN LEFT TO SYBRAND VAN NIE KERK STREET ETHAL ENTER WITH R545 CHURCH STREET TURN RIGHT WITH K ENTER WITH PROVINCIAL STREET TURN RIGHT TO
12.4	2100F57100LX10057655 - NEWCASTLE TO VREDE FROM NEWCASTLE TAXI RANK EXIT WITH VOLKTREKKER STREET TURN LEFT TO VREDE AND TURN RIGHT TO R543 TURN LEFT WITH KERK STRE RANK AND RETURN USING THE SAME ROUTE.		
12.5	2100F571005R10057656 - NEWCASTLE TO FRANKFORT		
	FROM NEWCASTLE TAXI RANK EXIT WITH VOORTREKKER STREET AND AND TURN LEFT TO ROAD R34 TURN RIGHT TO R103 AND TURN LEFT TO NAMAHADI STREET ENTER INTO APPROVED TAXI RANK IN FRANKFORT	R34 ENTER	R WITH BACK STREET FRANKFORT WITH RIGHT AND TURN RIGHT
12.6	2100F51205S210057657 - NEWCASTLE TO VEREENIGING		
	FROM NEWCASTLE TAXI RANK EXIT WITH VOLKTREKKER STREET AND TAND TURN LEFT TO ROAD R34 TURN RIGHT TO R103 AND TURN LEFT TO ENTER THE GENGHERTZOG STREET TURN RIGHT WITH STADICITY AND APPROVED VEREENIGING TAXI RANK AND RETURN USING THE SAME R	O R51 AND T TURN LEFT	URN RIGHT TO ROAD N3 AND TURN LEFT R54 TO VEREENIGING
12.7	2100F58207B610057659 - NEWCASTLE TO AMERSFOORT		
	FROM NEWCASTLE TAXI RANK EXIT WITH TERMINUS STREET TURN LEF N11 ROAD TO VOLKRUST ENTER VOLKRUST WITH LAINGSNEK STREET RANK AND RETURN.		
12.8	2100F582011410057634 - NEWCASTLE TO PIET RETIEF FROM NEWCASTLE TAXI RANK ENTER TERMINUS STREET, TURN RIGHT STRAIGHT. TURN LEFT AT KIRKLAND STREET, TURN LEFT INTO ALLEN S STRAIGHT TO CHARLESTOWN ENTER LANGS NEL STREET AT VOLKRUS PROCEED STRAIGHT TO VUKUZAKHE TOWN SHIP PROCEED ALONG R5- STREET PROCEED STRAIGHT THROUGH WAKKERSTROOM ENTER R54 F	STREET PRO ST PROCEED 43 ENTER VA	ICEED STRAIGHT, TURN LEFT NEAR RTI OFFICE ROAD PROCEED I STRAIGHT, TURN RIGHT AT DE KOCK STREET INTO R543, AN REBECK STREET AT WAKKERSTROOM, TURN LEFT AT KRUGER
12.9	2100F582025L10057652 - NEWCASTLE TO BETHAL FROM NEWCASTLE TAXI RANK EXIT WITH VOLTREKKER STREET AND TO ENTER TO VOLKRUST WITH LAINGSNEK TO AMEEFOORT N11 ENTER WITH TO MARGEZON ENTER WITH R39 TURN RIGHT TO R17, TURN RIGHT TO SCHWEPING STREET, TURN LEFT TO CHURCH STREET TURN LEFT AND RETURN USING THE SAME ROUTE.	ITH SCHEPIN R39 TO BET	IG STREET, TURN LEFT TO SYBRANDS VAN NIE KERK STREET R39 HAL TURN LEFT N17 ERMELO ROAD ENTER TO BETHAL
12.10	2100F57207DR10057654 - NEWCASTLE TO MEMEL FROM NEWCASTLE TAXI RANK EXIT VOLTREKKER STREET TURN LEFT I ROAD R34 TO MEMEL TURN RIGHT WITH EELIFEES STREET TO APPROV		
12.11	2202BR1205D010057666 - MADADENI TO GERMISTON FROM MADADENI CHECKERS LEFT TO BEER WHOLESALE, TURN RIGHT PASS MAGISTRATE OFFICE PROCEED TO TURN RIGHT AT INGAGANE RI STATION KARBOCHEM, TURN LEFT ENTER ROAD N11 AND TURN RIGHT M2 NORTH LEFT TO RAILWAY STREET GERMISTON TAXI RANK AND RET	IVER PROCE INTO ALLEN	ED TO MATUKUZA ROBOT PROCEED STRAIGHT TO RAILWAY
12.12	2100F58202BV10057643 - NEWCASTLE TO VOLKSRUST FROM NEWCASTLE TAXI RANK EXIT WITH VOLTREKER STREET, TURN L LEFT TO N11 ROAD VOLKRUST ENTER TO VOLKRUST WITH LAINGNEK S APPROVED VOLKSRUST TAXI RANK AND RETURN RIGHT WITH LOUWES	STREET, TUR	IN LEFT TO SAREL CILLIERS STREET AND TURN RIGHT INTO



LGKZNG12-2019-JUN

REGION: ALL

12.13 | 2202BQ8100JS10057644 - NEWCASTLE TO STANDERTON

FROM NEWCASTLE TAXI RANK EXIT WITH VOLKTREKER STREET TURN LEFT TO R34 KIRKLAND STREET AND TURN LEFT 31 ALLEN STREET AND TURN TO JOIN ROAD N11 TO VOLKRUST TO ENTER VOLKRUST WITH LAINGSNEK STREET AND TURN LEFT TO JOUBERT AND TURN RIGHT TO DANPIENAAR STREET ROAD R23ENTER STANDERTON WITH BOTHA STREET TURN RIGHT TO VRY STREET ENTER TO APPROVED STRANDERTON TAXI RANK EXIT WITH ANDRIES PRETORIUS STREET AND RETURN USING THE SAME ROUTE.

12.14 2100F58203DW10057647 - NEWCASTLE TO SECUNDA

FROM NEWCASTLE TAXI RANK EXIT WITH VOLTREK STREET AND TURN LEFT TO R34 KIRKLAND STREET AND TURN LEFT TO 31 ALLEN STREET AND TURN LEFT TO JOIN N11 ROAD TO VOLKRUST ENTER TO VOLKRUST WITH LAINGSNEK STREET AND TURN LEFT TO JOUBERT STREET AND TURN RIGHT TO DANPIENAAR STREET ROAD R23 ENTER TO STANDERTON WITH BOTHA STREET AND TURN RIGHT TO LOMBATH STREET AND TURN LEFT TO BOUMANN STREET R50 AND TURN RIGHT TO ROAD R546 AND TURN RIGHT TO A LUTHULI STREET AND TURN LEFT TO SEOKODIBENG ENTER TO APPROVED SECUNDA TAXI RANK WITH PAUL KRUGER STREET EXIT WITH ETTINNE ROSSEAU RETURNING THE SAME ROUTE.

12.12

SAME BOUTE

2202BQ2207B500057663 - NEWCASTLE TO UTRECHT



GAZETTE

LGKZNG12-2019-JUN

REGION: ALL

Gazette Number: LGKZNG12-2019-JUN Application Number: APP0112480 1) 2) Applicant: DM KUBEKA 4) Applicant Address: 3) P.O BOX141039 MADADENI ID NO. 5010130386083 Association: MADADENI TAXI OWNERS ASSOCIATION 2951 Existing Licence Holder Address: P O BOX 14139 Existing Licence Holder: MS KUBEKA 5) 6) ID NO. 4401105303081 MADADENI KWA-ZULU NATAL 2951 Type of application: DECEASED TRANSFER Operating Licence Number: LGKZN0103000826 8) 7) Vehicle Type: MINIBUS 1 X 14 (SEATED) + 0 (STANDING) 9) 10) Region: AMAJUBA 11) 2100F52207J510057625 · NEWCASTLE (MADADENI 6) TO VRYHEID FROM NEWCASTLE TAXI RANK IN NEWCASTLE PROCEED STRAIGHT FROM NEWCASTLE TAXI RANK AND FROM MADADENI SECTION 6 TO VRYHEID FROM NEWCASTLE TAXI RANK IN NEWCASTLE PROCEED STRAIGHT ACROSS TERMINUS STREET, INTO VOORTREKKER STREET, TURN LEFT AT KIRKLAND STREET, TURN RIGHT AT ALLAN STREET (MAIN STREET) PROCEED STRAIGHT VIA RABOR PARK SUBURBS, TURN LEFT ENTER NI ROAD PROCEED STRAIGHT, TURN RIGHT INTO P483 PROCEED STRAIGHT TURN LEFT AT CAVERN ROBOT TO (PICK UP POINT) SECTION 6 RETURN THE SAME ROAD TO CAVERN ROBOT, TURN LEFT AT ROBOT, ENTER P483 ROAD, VIA OSIZWENI TO UTRECHT, TURN RIGHT AT UTRECHT ROAD INTERSECTION ENTER R34 ROAD PROCEED. 12.1 12.2 2100F52206LS10057629 - NEWCASTLE TO DURBAN 2100F52206LS10057629 - NEWCASTLE TO DURBAN
FROM NEWCASTLE APPROVED TAXI RANK, PROCEED ACROSS TERMINUS STREET, TURN RIGHT AT VOORTREKKER STREET, TURN LEFT INTO
KIRKLAND STREET, TURN RIGHT ENTER ALLEN STREET PROCEED STRAIGHT, TURN RIGHT TO N11, TURN LEFT TO HELPMEKKAR, TURN RIGHT TO
PETERS ROAD, TURN RIGHT TO COLENSO ROAD, TURN LEFT TO R103, TURN LEFT TO N3, TURN LEFT TO ALICE STREET, TURN LEFT TO ALBERT
ROAD, TURN RIGHT TO MNGENI ROAD ENTER APPROVED DURBAN TAXI RANK CORNER OF UMNGENI ROAD AND OSBORN ROAD. RETURN WITH THE SAME ROUTE TO NEWCASTLE. 2202BR2202BR00057631 - MADADENI TO ALL SECTIONS
FROM MADADENI SHOPRITE SHOPPING CENTRE TO ALL SECTIONS WITHIN MADADENI TOWNSHIP. PICK AND DROP TO AND FROM AND TURN TO
MADADENI SHOPRITE SHOPPING CENTRE. 12.3 2202BQ2100F500057632 - NEWCASTLE TAXI RANK TO NEWCASTLE TOWNLANDS
FROM TAXI RANK INTO TERMINUS STREET TURN LEFT AT VOORTREKKER STREET TURN LEFT INTO KIRKLAND STREET, TURN LEFT INTO ALLEN
STREET, PROCEED STRAIGHT TURN RIGHT AT DRAKENSBURG DRIVE PROCEED STRAIGHT, VIA MONTE VISTA, TURN LEFT INTO AQUAMARINE DRIVE,
TURN RIGHT INTO AMETHYST ROAD PROCEED STRAIGHT TURN RIGHT AT DRAKENSBURG DRIVE, TURN LEFT INTO VICTORIA ROAD PROCEED
STRAIGHT VIA AMAJUBA LODGE, CHECKERS SHOPPING CENTRE, TURN RIGHT AT ROBOT INTO ALLEN STREET PICK AND DROP TO AND FROM. 12.4 RETURN WITH SAME ROUTE TO NEWCASTLE TAXI RANK. 12.5 2100F521005B10057640 - NEWCASTLE TO EMPANGENI. 2100F821005B10057640 - NEWCASTLE TO EMPANGENI.
FROM MADADENI SECTION 6 AND NEWCASTLE TAXI RANK. FROM NEWCASTLE TAXI RANK PROCEED ACROSS TERMINUS STREET INTO
VOORTREKKER STREET, TURN LEFT AT KIRKLAND STREET, TURN RIGHT AT ALLEN STREET PROCEED STRAIGHT VIA ARBOR PARK SUBURB, TURN
LEFT INTO N11 ROAD PROCEED STRAIGHT TURN RIGHT TO P483 ROAD VIA BLAAUBOSCH OSIZWENI TO UTRECHT, TURN RIGHT AT UTRECHT ROAD
INTERSECTION ENTER R34 ROAD PROCEED STRAIGHT TURN LEFT AT BLOODRIVER ENTER R33 ROAD AND R34 PROCEED STRAIGHT VIA STILWATER
BP GARAGE ON ROAD TO VRYHEID, TURN RIGHT AT CROSS ROADS BEFORE ENTERING VRYHEID PROCEED ON R34 ROAD VIA VRYHEID PROCEED
STRAIGHT VIA MELMOTH, TURN LEFT AT ENKWALINI NDUNDULU AREA PROCEED STRAIGHT ON R34 ENTER EMPANGENI MAIN ROAD TURN RIGHT AT
BOXER SHOPPING CENTER ENTER ?A? TAXI RANK EMPANGENI, RETURN SAME ROUTE TO MADADENI SECTION 6 NEWCASTLE. 12.6 2100F582026010057648 - NEWCASTLE TO ERMELO FROM NEWCASTLE TAXI RANK EXIT WITH VOLKTREKKER STREET AND TURN LEFT TO 34 KIRKLAND STREET AND TURN LEFT TO 31 ALLEN STREET AND TURN LEFT TO JOIN N11 ROAD TO VOLKRUST ENTER TO VOLKRUST WITH LAINGSNEK STREET AREMESFORT ENTER WITH N11 ROAD TO ERMELO WITH KIRK STREET AND TURN RIGHT TO NAUDE STREET TO APPROVED ERMELO TAXI RANK AND RETURN USING THE SAME ROUTE 12.7 2100F58201I410057649 - NEWCASTLE TO PIET RETIET FROM NEWCASTLE TAXI RANK EXIT WITH VOLKTREKKER STREET AND TURN LEFT TO R34 KIRKLAND STREET AND TURN LEFT TO 31 ALLEN STREET AND TURN LEFT VOLKRUST ROAD N11 ROAD TO VOLKRUST WITH LAINGSNEK STREET AND TURN RIGHT TO ROAD R543 TO WAKKERSTROOM TO AMABOLA ENTER WITH R543 TO PIET RETIEF ENTER WITH KRUGER STREET AND TURN WITH WEST END STREET AND TURN LEFT WITH BRAND STREET AND TURN LEFT WITH MARK STREET ENTER INTO APPROVED TAXI RANK IN PIET RETIEF AND RETURN USING THE SAME ROUTE. 12.8 2100F58100MX10057650 - NEWCASTLE TO WITBANK FROM NEWCASTLE TAXI RANK EXIT WITH VOLTREKKER STREET AND TURN LEFT TO 34 KIRKLAND STREET AND TURN LEFT INTO 31 ALLEN STREET ENTER VOLKRUST WITH LAINGSNEK STREET TO AMESFOORT N11 ENTER WITH SCHEOING STREET TURN LEFT TO SYBRAND VAN NIE KERK STREET R39 TO MARGEZON ENTER WITH R39 TURN RIGHT TO R17 TURN LEFT TO R39 TO BETHAL ENTER WITH R545 CHURCH STREET TURN RIGHT WITH CLER STREET TURN LEFT WITH R545 TURN LEFT TO PROVINCIAL ROAD TO WITBANK ENTER WITH PROVINCIAL STREET TURN RIGHT TO VOLKTREKER STREET TURN LEFT TO EADIE STREET IN WITBANK TO APPROVED WITBANK TAXI RANK AND RETURN. 12.9 2100F571005R10057656 - NEWCASTLE TO FRANKFORT FROM NEWCASTLE TAXI RANK EXIT WITH VOORTREKKER STREET AND TURN LEFT TO 34 KIRKLAND STREET AND TURN LEFT TO 31 ALLEN STREET AND TURN LEFT TO ROAD R34 TURN RIGHT TO R103 AND TURN LEFT TO R34 ENTER WITH BACK STREET FRANKFORT WITH RIGHT AND TURN RIGHT NAMAHADI STREET ENTER INTO APPROVED TAXI RANK IN FRANKFORT AND RETURN USING THE SAME ROUTE. 2100F51205S210057657 - NEWCASTLE TO VEREENIGING 12.10 FROM NEWCASTLE TAXI RANK EXIT WITH VOLKTREKKER STREET AND TURN LEFT TO 34 KIRKLAND STREET AND TURN LEFT TO 31 ALLEN STREET AND TURN LEFT TO ROAD R34 TURN RIGHT TO R103 AND TURN LEFT TO R51 AND TURN RIGHT TO ROAD N3 AND TURN LEFT R54 TO VEREENIGING ENTER THE GENGHERTZOG STREET TURN RIGHT WITH STADICITY AND TURN LEFT TO UNION STREET AND TURN LEFT TO BEACON FIELD ENTER TO APPROVED VEREENIGING TAXI RANK AND RETURN USING THE SAME ROUTE. 2100F52202BQ00057662 - NEWCASTLE TO NORMANDEEN FROM NEWCASTLE TAXI RANK EXIT WITH TERMINUS STREET TURN LEFT WITH SUTHERLAND STREET TURN RIGHT WITH SCOTT STREET TO LENNOXTON WITH ROAD P39 TO NORMANDIEN PICK AND DROP RETURNING USING SAME ROUTE.

FROM NEWCASTLE TAXI RANK WITH VOORTREKKER STREET TURN LEFT TO 34 KIRKLAND STREET AND TURN LEFT TO 31 ALLEN STREET AND TURN LEFT TO JOIN N11 ROAD TURN RIGHT TO UTRECHT ROAD AND TURN LEFT TO UTRECHT INTO APPROVED TAXI RANK AND RETURN BACK USING THE



LGKZNG12-2019-JUN

REGION: ALL

2100F521004P10057664 - NEWCASTLE TO DUNDEE. 12.13

FROM NEWCASTLE APPROVED TAXI RANK PROCEED ACROSS TERMINUS STREET, ENTER VOORTREKKER STREET TURN LEFT TO KIRKLAND STREET, TURN RIGHT ENTER ALLEN STREET, PROCEED TURN LEFT TO N11 PROCEED STRAIGHT TURN LEFT TO R621 VIA NDH ENTER PROCEED STRAIGHT VIA HUTTERNSPRUT TURN LEFT TO DUNDEE ENTER LANDMAN STREET TURN LEFT ENTER DUNDEE APPROVED TAXI RANK RETURN WITH SAME ROUTE TO NEWCASTLE.

12.14 2202BR2202BR00057620 - MADADENI (JOBSTOWN / EMASONDEZA) TO MADADENI

FROM KWADANISA STOP JOBSTOWN, TURN RIGHT ON ROAD D1335, VIA ZUKA TRUST FARM, TURN LEFT JOBSTOWN SCHOOL AND ISIKHALISEZWE S. PRIMARY SCHOOL, PROCEED ACROSS THEKU RIVIA MASKRAAL PROCEED STRAIGHT, ENTER SECTION MADADENI, TURN RIGHT AT ISCOR HOSTEL, VIA ISCOR HOSTEL (INGQAYI HOSTEL) PROCEED STRAIGHT TURN LEFT AT EMATSHENI AMHLOPHE, TURN RIGHT AT CORNER HOUSE KWAMDLALOSE PROCEED STRAIGHT TURN LEFT SHOPRITE CHECKERS ENTER CHECKERS APPROVED TAXI RANK OFF-LOAD AND RETURN WITH SAME ROUTE TO MASONDEZA, ALTERNAIVE ROUTE FROM KWAMDLALOSE CORNER HOUSE PROCEED STRAIGHT VIA CHECKERS HOPPING CENTER, VIA SECTION 3 CLINIC, TURN RIGHT AT ROAD INTERSECTION PROCEED STRAIGHT VIA KWASIBALI TURN LEFT AT METHODIST CHURCH PROCEED STRAIGHT VIA SECTION 1 TAXI RANK VIA EKHUZANI, VIA EMBONGOLWENI, VIA BPG ORBEGE, VIA IKHWEZI SECTION, VIA MADADENI POLICE STATION AT THE ROBOT TURN LEFT PROCEED STRAIGHT ENTER MAGISTRATE AND WELLEADE ORBEGE PARAIGE AND ADD A ORBEGE OF DEPLIENT HE SAME POLITE TO TURN LEFT PROCEED STRAIGHT ENTER MAGISTRATE AND WELFARE OFFICE PARKING AND LOAD / OFFLOAD. RETURN THE SAME ROUTE TO

12.15 2202BB2202BB00057621 - MADADENI TO MADADENI (SIBHASHA KII BARCHAN)

FROM NEWCASTLE TAXI RANK, TURN LEFT INTO TERMINUS STREET, TURN RIGHT AT VOORTREKKER STREET, TURN LEFT AT KIRKLAND STREET, AND TURN RIGHT AT ALLEN STREET.

ALTERNATIVE.

FROM NEWCASTLE TAXI RANK, TURN RIGHT AT TERMINUS STREET, TURN LEFT AT SUTHERLAND STREET, TURN LEFT AT HOSPITAL VIA PROVINCIAL HOSPITAL NEWCASTLE PRISON TURN RIGHT INTO ALLEN STREET, PROCEED TURN RIGHT INTON11 LADYSMITH ROAD, TURN RIGHT TO INDIAN VILLAGE RETURN SAME ROUTE ACROSS N11, LEFT INTO KILBARCHEN VILLAGE, TURN LEFT AT 4TH AVENUE RETURN SAME ROUTE TURN LEFT INTO INGAGANE ROAD, TURN LEFT TO KILBARCHEN GOLF CLUB RETURN SAME ROUTE TURN LEFT, AT BUTHELEZI STREET VIA OLD POWERSTATION. PROCEED STRAIGHT INTO INGAGANE TOWNSHIP TURN LEFT INTO INGAGANE CLUB INTO 3RD AVENUE AT INGAGANE TOWNSHIP OFFICE RETURN WITH SAME ROUTE TO MADADENI.

ROUTE FROM NEWCASTLE TAXI RANK PROCEED ACROSS TERMINUS STREET, TURN LEFT AT VOORTREKKER STREET, TURN RIGHT AT KIRKLAND STREET, PROCEED STRAIGHT TURN LEFT AT SUTHERLAND STREET VIA PICK N PAY SHOPPING CENTER VIA TECHNIKON SA. TURN LEFT AT HOSPITAL STREET PROCEED STRAIGHT TURN RIGHT ALLEN STREET VIA ARBOO PARK SUBURB, TURN LEFT ENTER N11 TURN RIGHT INTO P483 ROAD TO MADADENI, OSIZWENI AND UTRECHT, TURN RIGHT KARBOCHEM VIA KARBOCHEM PROCEED STRAIGHT VIA ROY POINT CEMETERY, PROCEED STRAIGHT ENTER VEZIBUHLE SETTLEMENT (KNOWN AS EMPONGPONGWENI) RETURN WITH THE SAME ROUTE TO NEWCASTLE APPROVED TAXI RANK. ALTERNATIVE TO ROUTE 11TURN RIGHT TO BALLANGEIGCH AND RETURN AND TURN LEFT TO VEZIBUHLE.

12.16 2100F52202BQ00057623 - NEWCASTLE TO NEWCASTLE (IMPONDO/BAHLOKAZI)

FROM NEWCASTLE APPROVED TAXI RANK, TURN RIGHT AT TERMINUS STREET, TURN LEFT AT GURTHERLAND STREET, TURN RIGHT AT SCOTTS STREET, VIA PICK N PAY SHOPPING CENTRE, PROCEED STRAIGHT VIA CAPRICORNA HOTEL, ENTER BOUNDARY STREET AT LENOXTON TOWNSHIP, STREET, VIA PICK N PAY SHOPPING CENTRE, PROCEED STRAIGHT VIA CAPRICOMNA HOTEL, ENTER BOUNDARY STREET AT LENOXTON TOWNSHIP, PROCEED VIA CALTEX GARAGE (PETROL), VIA RICHVIEW CIVIC HALL, VIA BABS SCRAP YARD, VIA NCANDU COMBINED SCHOOL, TURN LEFT AT CHEMSFORD ROAD, VIA FARMERS ASSOCIATION AUCTION SALE, TURN RIGHT TO ROAD D502 TO EKUSENI YOUTH DEVELOPMENT CENTRE, ENTER CHEMPSFORD ROAD, PROCEED STRAIGHT. AT CHEMPSFORD DAM, TURN RIGHT INTO ROAD R621 TO BAHLOKAZI HIGH SCHOOL. RETURN WITH THE SAME ROUTE FROM GIJIMA SCHOOL R621, TURN CHEMPSFORD WATER WORKS. RETURN WITH THE SAME ROUTE FROM GIJIMA SCHOOL R621, TURN RIGHT AT CHELMSFORD DAM. RETURN WITH THE SAME ROUTE TO NEWCASTLE APPROVED TAXI RANK.

12.17 2100E52207I010057635 - NEWCASTLE TO MONDLO

ROM APPROVED TAXI RANK IN NEWCASTLE PROCEED STRAIGHT ACROSS TERMINUS STREET INTO VOORTREKKER STREET, TURN LEFT A KIRKLAND STREET, TURN RIGHT AT ALLEN STREET PROCEED STRAIGHT, VIA ARBOR PARK SUBURB. TURN LEFT ENTER N11 ROAD, TURN RIGHT INTO P483 ROAD VIA OSIZWENI TO UTRECHT, TURN RIGHT AT UTRECHT ROAD INTERSECTION ENTER ROAD R34 ROAD. PROCEED STRAIGHT AT BLOOD RIVER PROCEED STRAIGHT ACROSS R33 ROAD ENTER P54 ROAD TO NQUTHU, TURN LEFT AT KWAGRACE SHOPPING CENTRE PROCEED STRAIGHT ON THAT ROAD ENTER MONDLO. TURN LEFT TO MONDLO TAXI RANK. RETÚRN SAME ROUTE TO NEWCASTLE.

12.18 2100E52207GY10057636 - NEWCASTLE TO NOUTU

ROM APPROVES TAXI RANK IN NEWCASTLE PROCEED STRAIGHT ACROSS TERMINUS STREET INTO VOORTREKKER STREET, TURN LEFT A KIRKLAND STREET, TURN RIGHT AT ALLEN STREET PROCEED STRAIGHT, VIA ARBOR PARK SUBURB, TURN LEFT ENTER N11 ROAD THEN TURN RIGHT INTO P483 ROAD VIA OSIZWENI ROAD TO UTRECHT, TURN RIGHT AT UTRECHT ROAD INTERSECTION ENTER R34 ROAD. PROCEED STRAIGHT AT BLOOD RIVER CROSSROAD PROCEED ACROSS R33 ROAD ENTER P54 ROAD TO NQUTHU APPROVED TAXI RANK DESTINATION. RETURN SAME

12.19 2202BQ2207.I810057637 - NEWCASTLE TO PAUL PIETERSBURG

2202Bd220/J81005/637 - NEWCASTLE TO PAULPIETENSUNG
FROM NEWCASTLE TAXI RANK, PROCEED STRAIGHT ACROSS TERMINUS STREET INTO VOORTREKKER STREET PROCEED STRAIGHT, TURN LEFT AT
KIRKLAND STREET, TURN RIGHT AT ALLEN STREET PROCEED STRAIGHT VIA ARBOR PARK SUBURB, TURN LEFT ENTER N11 ROAD PROCEED
STRAIGHT, TURN RIGHT INTO P483 VIA OSIZWENI TO UTRECHT, TURN RIGHT AT UTRECHT ROAD INTERSECTION ENTER R34 ROAD PROCEED
STRAIGHT, TURN LEFT AT BLOOD RIVER ENTER R33 ROAD AND R34 PROCEED STRAIGHT TO VRYHEID, TURN LEFT AT STILWATER BP GARAGE PROCEED STRAIGHT ENTER R33 ROAD TO PAULPIETERSBURG TURN RIGHT AT KRUGER STREET PROCEED STRAIGHT ENTER PAULPIETERSBURG TAXI RANK. RETURN SAME ROUTE TO NEWCASTLE.

12.20

210079/2017010037034 - NEWOASTLE TO MINIED TO MINIED TO 34 KIRK STREET TURN LEFT TO 31 ALLEN STREET AND TURN LEFT TO ROAD R34 TO MEMEL TURN RIGHT WITH EELIFEES STREET TO APPROVED MEMELSDORP TAXI RANK AND RETURN USING THE SAME ROUTE.



LGKZNG12-2019-JUN REGION: ALL

1)	Application Number: APP0112483	2)	Gazette Number: LGKZNG12-2019-JUN
-,	Applicant: TJ NKOSI ID NO. 8111075209087 Association: OSIZWENI UTRECHT B.TAXI ASSOCIATION	4)	Applicant Address: P.O BOX 50284 OSIZWENI 2952
	Existing Licence Holder: MA NKOSI ID NO. 5606265723089	6)	Existing Licence Holder Address: P O BOX 50284 OSIZWENI KWAZULU-NATAL
	T		2952
,	Type of application: DECEASED TRANSFER	8)	Operating Licence Number: LGKZN0103000358
	Vehicle Type: MINIBUS Region: AMAJUBA	10)	1 X 15 (SEATED) + 0 (STANDING)
,			
12.1	2100F52100F500047405 - NEWCASTLE (TERMINUS STREET) TO NEWCASTLE FROM NEWCASTLE TAXI RANK, TERMINUS STREET, LEFT INTO KIRKLAND S' TUGELA STREET (INCANDU PARK), RIGHT INTO HJ VAN ECK STREET, LEFT I DRAKENSBERG STREET, LEFT INTO VICTORIA ROAD, RIGHT INTO ALLEN ST	TREET, L	LEFT INTO ALLEN STREET, RIGHT INTO DRAKENSBERG, LEFT INTO JAMARINE STREET, RIGHT AMETHYST STREET, RIGHT
12.2	2100F521005B10047394 - NEWCASTLE TO NONGOMA		
	FROM NEWCASTLE TAXI RANK, LEFT KIRKLAND, RIGHT ALLEN STREET, LEF NONGOMA TAXI RANK AND RETURN.	T N11, R	IGHT MR483, RIGHT R34 LEFT R33 ONTO R69 RIGHT INTO R618 TO
12.3	2100F52100NE10047395 - NEWCASTLE TO EMPANGENI		
	FROM NEWCASTLE TAXI RANK TURN LEFT INTO KIRKLAND STREET, TURN F MR483, TURN RIGHT INTO R34, INTO THE TAXI RANK IN EMPANGENI AND RE		TO ALLEN STREET, TURN LEFT INTO N11, TURN RIGHT INTO
12.4	2100F52100GN10047396 - NEWCASTLE TO NQUTHU		
	FROM NEWCASTLE TAXI RANK LEFT KIRKLAND RIGHT ALLEN STREET LEFT RANK AND RETURN.	N11 RIG	HT MR483 RIGHT R34 ONTO NKANDE ROAD TO NQUTHU TAXI
12.5	2100F52100M110047397 - NEWCASTLE TO DUMBE		
	FROM NEWCASTLE TAXI RANK, LEFT KIRKLAND RIGHT ALLEN LEFT N11 LEF PAULPIETERSBURG AND RETURN.	T MR483	RIGHT R34 LEFT R33 RIGHT DUMBE TAXI RANK IN
12.6	2100F521004R10047398 - NEWCASTLE TO VRYHEID		
	FROM NEWCASTLE TAXI RANK, LEFT INTO KIRKLAND RIGHT ALLEN STREET RETURN.	LEFT MI	R483 RIGHT R34 LEFT R33 LEFT TO R33 VRYHEID TAXI RANK AND
12.7	2100F52100H310047399 - NEWCASTLE TO DURBAN		
	FROM NEWCASTLE TAXI RANK, LEFT KIRKLAND, RIGHT ALLEN STREET, RIG RIGHT TO UMGENI ROAD DURBAN TAXI RANK AND RETURN.	HT N11,	LEFT N3, LEFT INTO ALICE STREET LEFT INTO ALBERT STREET
12.8	2202BQ2207BP10189241 - NEWCASTLE TO DUNDEE		
	FROM NEWCASTLE TAXI RANK, LEFT KIRKLAND, RIGHT ALLEN STREET, RIG	HT N11,	LEFT R621 LEFT R68 TO DUNDEE TAXI RANK AND RETURN
12.9	2100F521003Q10047402 - UTRECHT TO NEWCASTLE		
	FROM UTRECHT TAXI RANK INTO R34, INTO MR483, INTO N11, INTO ALLEN S RANK IN NEWCASTLE.	STREET,F	RIGHT INTO VOORTREKKER STREET TO TERMINAS STREET TAXI
12.10	2202BS2100F600047408 - OSIZWENI TAXI RANK TO UTRECHT TAXI RANK		
	FROM OSIZWENI TAXI RANK, RIGHT INTO MR483, LEFT R34, RIGHT TO UTRE	CHT TAX	(I RANK AND RETURN.
12.11	2202BS2100F600047418 - OSIZWENI TOP RANK P209 TO KWA-MDAKANE TAX	I RANK	
	FROM OSIZWENI TOP RANK P209 ROAD TO KWA-MDAKANE TAXI RANK AND	RETURN	l.
12.12	2202BS2100F500047416 - OSIZWENI TAXI RANK OB1 TO NEWCASTLE (TERMI	NUS STF	REET TAXI RANK)
	FROM OSIZWENI TAXI RANK OB1 STREET, TURN LEFT INTO MR483, RIGHT IN HARDING STREET, RIGHT INTO ALLEN STREET, LEFT INTO KIRKLAND STREET TAXI RANK NEWCASTLE AND RETURN.		
12.13	2100F521004P10047400 - NEWCASTLE TO PIETERMARITZBURG		
	FROM NEWCASTLE TAXI RANK, LEFT KIRKLAND, RIGHT ALLEN STREET, RIG PIETERMARITZBURG TAXI RANK AND RETURN.	HT N11,	LEFT INTO N3 RIGHT INTO CHURCH STREET TO



LGKZNG12-2019-JUN

REGION: ALL

Application Number: APP0112487 1)

Applicant: JF KHUZWAYO 3)

ID NO. 5401235717084

Association: DASSENHOEK TAXI ASSOCIATION

Type of application: NEW OPERATING LICENCE

Gazette Number: LGKZNG12-2019-JUN 2)

Applicant Address: 4) O BOX 2545 MARIANHILI **PINETOWN**

KWANDENGEZI

Existing Licence Holder Address: 6)

NOT APPLICABLE

Existing Licence Holder: NOT APPLICABLE **ID NO.** NOT APPLICABLE 5)

Operating Licence Number: LGKZN1503001049 8)

1 X 15 (SEATED) + 0 (STANDING) 10)

Vehicle Type: MINIBUS 9)

7)

12.1

Region: DURBAN WEST 11)

2206NB2206RK00047938 - DASSENHOEK TO PINETOWN VIA GERMANY.

FROM DASSENHOEK TAXI RANK TURN LEFT INTO MILKY WAY, PROCEED AND TURN LEFT INTO OLD RICHMOND ROAD M1 WHICH BECOMES RICHMOND ROAD THEN TURN LEFT INTO GLENUEGIE ROAD, TURN RIGHT INTO LAUTH AND THEN LEFT INTO CROMPTON STREET, TURN LEFT INTO SHEPSTONE ROAD, RIGHT INTO ESCOMBE ROAD AND LEFT INTO CHELSEA AVENUE AND LEFT INTO NEW GERMANY SHOPPING CENTRE.

FROM NEW GERMANY DROP OFF/PICK UP POINT TURN RIGHT INTO CHELASEA AVENUE AND THEN RIGHT INTO ESCOMBE ROAD, LEFT INTO SHEPSTONE ROAD AND RIGHT INTO CROMPTON PROCEED AND TURN RIGHT INTO OLD MAIN ROAD THEN LEFT INTO ANDERSON STREET TAXI RANK IN PINETOWN, TURN LEFT INTO OLD MAIN ROAD WHICH BECOME RICHMOND ROAD M1 THEN THE REST IS THE SAME AS FORWARD ROUTE.

12.2 2206NB21004R00047939 - DASSENHOEK TO DURBAN

> FROM DASSENHOEK TAXI RANK INTO MILKY WAY, PROCEED STRAIGHT AND TURN LEFT INTO OLD RICHMOND ROAD M1 WHICH BECOMES RICHMOND ROAD, TURN RIGHT ONTO THE N3 FREE WAY RAMP TOWARDS DURBAN, PROCEED ALONG OLD DUTCH ROAD WHICH BECOMES ALICE STREET THEN RIGHT INTO MARKET ROAD AND RIGHT AGAIN INTO SERVICE ROAD THEN PROCEED TO UNIVERSITY AVENUE RANK NO.98

FROM RANK NO.98 UNIVERSITY AVENUE TURN RIGHT INTO LANCERS ROAD AND RIGHT INTO ALIWAL ROAD THEN INTO CANON GATE ROAD AND PROCEED ONTO THE N3 FREE WAY RAMP, PROCEED ALONG N3 FREE WAY AND TURN LEFT INTO RICHMOND ROAD M1 WHICH BECOMES OLD RICHMOND ROAD, TURN RIGHT ONTO MILKY WAY THEN THE REST IS THE SAME AS FORWARD ROUTE.



LGKZNG12-2019-JUN

REGION: ALL

1) Application Number: APP0112490

3) Applicant: MB NDLOVU ID NO. 6004025641081

Association: UNITED TAXI ASSOCIATION

5) Existing Licence Holder: NOT APPLICABLE

ID NO. NOT APPLICABLE

7) Type of application: NEW OPERATING LICENCE

9) Vehicle Type: MINIBUS TAXI

11) Region: UMGUNGUNDLOVU

2) Gazette Number: LGKZNG12-2019-JUN

4) Applicant Address: 104 TURNBULL ROAD RIDGE PARK KWA-ZULU NATAL

6) Existing Licence Holder Address:

NOT APPLICABLE

8) Operating Licence Number: LKNKZN0125876

10) 1 X 9-16 (SEATED) + 0 (STANDING)

12.1 2202KR2100H310047455 - CLAN SYNDICATE - PIETERMARITZBURG

INBOUND

FROM (ORIGIN): CLAN SYNDICATE (KPX0049)TO (DESTINATION): QUEEN STREET TAXI TERMINAL (KPX0030)ROUTE: UNNAMED ROAD, P56, P9, UNNAMED ROAD, D239, P9, MR6, BHAMBAHTA (GREYTOWN), D73 CHURCH, OLD MARKET, LANGALIBALELE, (LONGMARKET), MSUKWANA (EAST), CAI CLITA

OUTBOUND FROM (ORIGIN): QUEEN STREET TAXI TERMINAL (KP0030) TO (DESTINATION): CLAN SYNDICATE - P526 (KPX0049)ROUTE: CHUTNEY, CHURCH, BHAMBATHA (GREYTOWN), D73MR6, P9, D239, UNNAMED ROAD, P9, P526, UNNAMED ROAD.

12.2 | 2202KR2202L300047461 - CRAMMOND / CLARIDGE

INBOUND:

FROM CRAMMOND - P9 /P526 (KP0083)TO (DESTINATION): QUEEN STREET TAXI TERMINAL (KPX0030)ROUTE P9, OTTOS BLUFF, BHAMBATHA, (GREYTOWN) CHURCH, OLD MARKET, LANGALIBALELE, (LONGMARKET) MSUKWANA (EAST), CACUTTA OUTBOUND FROM QUEEN STREET TAXI TERMINAL (KPX0030) TO CRAMMOND - P9 /P526 (KPX0083) ROUTE: CHTNEY, CHURCH, BHAMBATHA (GREYTOWN), P9

12.3 2202C72100GG10047470 - CONDITIONS/RESTRICTIONS

1.PASSENGERS MAY BE PICKED UP AND/OR SET DOWN ONLY AT DESIGNATED TAXI RANK OR TAXI STOP, WHICH SHALL EXCLUDE BUS STOPS.

2.ENTRY OR RANKING ON PRIVATE PROPERTY IS NOT PERMITTED WITHOUT PERMISSION OF THE LANDLORD, A COPY OF WHICH MUST BE SUPPLIED TO THE BOARD BEFORE ISSUE OPERATING LICENSE.

3. WITHOUT HAVING ENTERED INTO AN AGREEMENT WITH OTHER OPERATORS ON A COMMON ROUTE, AS CONTEMPLATED BY SECTION 88 (2) (B) OF ACT 22 OF 2000, THE PICKING UP OR SETTING DOWN OF PASSENGERS ON SUCH ROUTE IS NOT PERMITTED. A COPY OF SUCH AGREEMENT MUST BE SUPPLIED TO THE BOARD.

4.AT RANKS, WHETHER ON -STREET OR OFF-STREET, ONLY THE TAXIS THAT CAN BE ACCOMMODATED IN THE DEMARCATED AREA MAY OCCUPY THE RANK, EXCESS VEHICLES MUST HOLD ELSEWHERE AT DESIGNATED HOLDING AREAS.

5.RANK PERMITS OR LETTERS OF AUTHORITY MUST BE PRODUCED IN RESPECT OF ALL RANKS IN MUNICIPAL ARREARS, IN PARTICULAR MAJOR TOWNS AND CITIES.

6.THE ALLOCATION OF ANY ROUTE OR PORTION OF A ROUTE IS SUBJECT TO THE CONDITION THAT IT HAS BEEN APPROVED AND ALLOCATED IN GOOD FAITH AND THAT SUCH ROUTE WILL BE INVALID SHOULD IT TRANSPIRE THAT THE ROUTE OR PORTION THEREOF WILL, OR HAS CAUSED CONFLICT DUE TO IT HAVING BEEN APPROVED BASED ON INCORRECT OR FALSE INFORMATION SUPPLIED TO THE BOARD OR AS A RESULT OF AN ERROR. IN SUCH INSTANCE THE OPERATING LICENSE MUST BE RETURNED TO THE BOARD FOR CORRECTION.

7.THE VEHICLE MUST BE COVERED BY MOTOR VEHICLE INSURANCE AS WELL AS PERSONAL LIABILITY INSURANCE.



LGKZNG12-2019-JUN

REGION: ALL

1) Application Number: APP0112493

3) Applicant: L MOODLEY ID NO. 5408265212084

ID NO. 5408265212084
Association: SOUTHGATE TAXI ASSOCIATION

5) Existing Licence Holder: NOT APPLICABLE ID NO. NOT APPLICABLE

7) Type of application: NEW OPERATING LICENCE

9) Vehicle Type: MINIBUS TAXI11) Region: GREATER NORTH

2) Gazette Number: LGKZNG12-2019-JUN

4) Applicant Address: 40 ROSEHAVEN RD FORESTHAVEN, PHOENIX DURBAN KWA ZULU NATAL

6) Existing Licence Holder Address: NOT APPLICABLE

8) Operating Licence Number: LKNKZN0151712

10) 1 X 9-16 (SEATED) + 0 (STANDING)

12.1 2206SD21004R00049010 - 1. SOUTHGATE TO DURBAN

1.1 FROM UNOFFICIAL TAXI RANK ON R102 (NEAR WHITEHOUSE SHOPPING CENTRE) INTO R102, INTO STONEBRIDGE DRIVE,LEFT INTO RISEGATE DRIVE, ALONG RISEGATE DRIVE, RIGHT AGAIN INTO RISEGATE DRIVE LEFT INTO STONEBRIDGE DRIVE, RIGHT INTO PARKMEAD AVENUE, RIGHT INTO GREENBURY DRIVE, LEFT INTO MACARA STREET, LEFT INTO SPIRE STREET), RIGHT INTO PHOENIX HIGHWAY (SPINE ROAD), RIGHT INTO R102, LEFT INTO KWAMASHU HIGHWAY (M25), INTO NORTH COAST ROAD INTO UMGENI ROAD- (INTO SOLDIERS WAY TAXI RANK OR INTO SOLDIERS WAY, RIGHT INTO PINE STREET, RIGHT INTO FIELD STREET, RIGHT INTO SOLDIERS WAY TAXI RANK OR RIGHT LEOPOLD STREET, RIGHT INTO WARWICK AVENUE, LEFT INTO ETNA LANE, AND PROCEED TO CANONGATE ROAD/WARWICK AVENUE TAXI RANK).

1.2 FROM AN UNOFFICIAL TAXI RANK ON R102 (NEAR WHITEHOUSE SHOPPING CENTRE) ALONG THE INNER CIRCLE ROUTES INDICATED ABOVE, INTO PHOENIX HIGHWAY, RIGHT INTO R102, RIGHT INTO MOUNT MORIAH DRIVE, LEFT INTO SIMUNYE AVENUE, BACK RIGHT INTO MOUNT MORIAH DRIVE RIGHT INTO R102, LEFT INTO KWAMASHU HIGHWAY (M25), RIGHT INTO THE NATIONAL ROUTE (N2), ALONG THE N2, LEFT INTO AN ON-RAMP TO THE N3 ALONG THE N3, LEFT INTO OFF-RAMP TO THE BEREA ROAD NORTH OR PROCEED STRAIGHT ALONG N3, OLD DUTCH ROAD, INTO ALICE STREET-[RIGHT INTO MARKET ROAD, RIGHT INTO LEOPOLD STREET, RIGHT INTO WARWICK AVENUE, LEFT INTO ETNA LANE AND PROCEED TO CANONGATE ROAD/WARWICK AVENUE TAXI RANK OR ALONG ALICE STREET, RIGHT INTO SOLDIERS WAY, INTO SOLDIERS WAYINTO SOLDIERS WAY TAXI RANK OR PROCEED ALONG SOLDIERS WAY, RIGHT INTO PINE STREET, RIGHT INTO FIELD STREET, AND PROCEED TO SOLDIERS WAY TAXI RANK.

12.2 2206SD2206RK00049011 - SOUTHGATE TO PINETOWN/WESTMEAD

INWARD ROUTE

2.1 FROM AN UNOFFICIAL TAXI RANK ON R102 (NEAR WHITEHOUSE SHOPPING CENTRE) ALONG R102, LEFT INTO GLEN ANIL STREET, RIGHT INTO OLD NORTH COAST ROAD, RIGHT INTO NORTH COAST ROAD, LEFT INTO AN-RAMP TO THE NATIONAL ROUTE (N2),ALONG THE N2, N3 LEFT INTO AN OFF-RAMP TO UNDERWOOD ROAD, RIGHT INTO UNDERWOOD ROAD, RIGHT INTO STAPLETON ROAD (M5), LEFT INTO OLD MAIN ROAD M31), INTO RICHMOND ROAD (), RIGHT INTO ALEXANDER ROAD, LEFT INTO MOSS ROAD AND PROCEED TO WESTMEAD AREA DIRECT AND RETURN.

FROM AN UNOFFICIAL RANK ON R102 (NEAR WHITEHOUSE SHOPPING CENTRE), INTO STONEBRDGE DRIVE, LEFT INTO RISEGATE DRIVE, ALONG RISEGATE DRIVE AND RETURN TO RISEGATE TURNING RIGHT INTO RISEGATE DRIVE, LEFT INTO STONEBRIDGE DRIVE, RIGHT INTO PARKMEAD AVENUE, RIGHT INTO GREENBURY DRIVE, LEFT INTO TOWER ROAD, LEFT INTO CARDINAL ROAD, RIGHT INTO STONEBRIDGE DRIVE, LEFT INTO ACARA STREET, LEFT INTO SPINE STREET, RIGHT INTO PHOENIX HIGHWAY (SPINE ROAD), RIGHT INTO R102, AND PROCEED TO AN UNOFFICIAL TAXI BANK ON R102 (NEAR WHITEHOUSE SHOPPING CENTRE), AND CONTINUE TO PINETOWN USING ROUTE 2.1 ABOVE.

FROM AN UNOFFICIAL RANK ON R102 (NEAR WHITEHOUSE SHOPPING CENTRE), INTO R102, RIGHT INTO MOUNT MORIAH DRIVE, LEFT INTO SIMUNYE AVENUE PICKING UP PASSENGERS IN MOUNT MORIAH, AND RETURN TO SIMUNYE AVENUE, RIGHT INTO MOUNT MORIAH DRIVE, RIGHTINTO THE PROVINCIAL ROAD (R102), ALONG R102, LEFT INTO KWAMASHU HIGHWAY (M25), RIGHT INTO ON-RAMP TO THE NATIONAL ROUTE (N2), LEFT UNDER THE BRIDGE AT SPAGHETTI JUNCTION JOINING THE N3, ALONG THE N3, LEFT INTO OFF-RAMP, TO UNDERWOOD ROAD AND PROCEED TO WESTMEAD AS IN 2.1 ABOVE.

RETURN ROUTE

FROM THE STARTING POINT IN WESTMEAD, INTO MOSS ROAD, RIGHT INTO ALEXANDER ROAD, RIGHT INTO RICHMOND ROAD, LEFT INTO AN ON-RAMP INTO THE N3, ALONG THE N3, LEFT INTO AN ON-RAMP TO THE N2, ALONG THE N2, TURN LEFT ON AN OFF-RAMP TO KWAMASHU HIGHWAY (M25), ALONG THE M25, LEFT INTO AN OFF-RAMP TO THE PROVINCIAL ROAD R102), RIGHT INTO R102, ALONG R102 AND PROCEED TO ANY OF THE ABOVE DESTINATIONS.



LGKZNG12-2019-JUN

REGION: ALL

Application Number: APP0112495

3) Applicant: MN NDHLANGAMANDLA

ID NO. 6703160561083 Association: NOT AVAILABLE

Existing Licence Holder: NOT APPLICABLE

ID NO. NOT APPLICABLE

Type of application: NEW OPERATING LICENCE

Vehicle Type: OTHER

Region: AMAJUBA

Gazette Number: LGKZNG12-2019-JUN 2)

Applicant Address: 4) P.O BOX 11067 AMAJUBA NEWCASTLE

Existing Licence Holder Address: 6)

NOT APPLICABLE

Operating Licence Number: NOTAVAILABLE 8)

10) 1 X 0 (SEATED)

KZPRERC2787622 - SCHOLARS AND THEIR PERSONAL EFFECTS:

KZPRERCZ787622 - SCHOLARS AND THEIR PERSONAL EFFECTS:

27 MBRIZANE CRESCENT TO MZAMO HIGH SCHOOL
STARTING POINT FROM NCANDU PARK, 27 MBRIZANE CRESCENT STRAIGHT DOWN AND TURN LEFT AT THE BEND. MY FIRST STOP PICKS UP TWO
CHILDREN AT 36 MBRIZANE CRESCENT. GO STRAIGHT TO TUGELA STREET AND TURN RIGHT TO DRAKENSBERG AVENUE AND PICK UP 4 CHILDREN
ALONG THAT ROAD AT VARIOUS HOMES. GO STRAIGHT TURN RIGHT AT THE T-JUNCTION DRIVE STRAIGHT OVER AMCOR DAM BRIDGE. TURN LEFT
DRIVING DOWN TOWARDS ALBERT WESSEL STREET. AT THE ROBOT TURN LEFT ON TO ALBERT WESSEL DRIVE STRAIGHT UNDER THE BRIDGE AND
STRAIGHT AT THE ROBOT TOWARDS WAMATHUKUSA PICK UP 5 CHILDREN, AT MANELA STREET NO R.46 AND GO BACK TO ALBERT WESSER. AT THE
ROBOT TURN LEFT ON TO P41 DRIVING TOWARDS H39 PICK UP 2 CHILDREN THERE ALONG THE ROAD. DRIVE STRAIGHT ON THE ROAD ICANT MY
LAST PICK OF 2 CHILDREN. UPON MY LAST PICK UP DRIVE TOWARDS NINE-MIRE ROBOT TURN RIGHT AND GO STRAIGHT ON THE ROAD TURN LEFT
ALONG THE ROAD WHEN YOU REACH MZAMO HIGH SCHOOL, DROP OFF THE CHILDREN. GO BACK TO WAIT FOR THE CHILDREN TO COME OUT OF
SCHOOL IN THE AFTERNOON I USE THE SAME ROUTE ON REVERSE TO DROP THEM OFF.



LGKZNG12-2019-JUN

REGION: ALL

	Pro	vince of KwaZulu-Natal				
1)	Application Number:	APP0112502	2)	Gazette Number: LGKZNG12-2019-JUN		
3)	Applicant: ST NGCOE ID NO. 380603527208 Association: BHAMSH		4)	Applicant Address: PO BOX 359 DALTON KWA ZULU NATAL 3201		
5)	Existing Licence Hold ID NO. NOT APPLICAL	ler: NOT APPLICABLE BLE	6)	Existing Licence Holder Address: NOT APPLICABLE		
7)	Type of application: N	IEW OPERATING LICENCE	8)	Operating Licence Number: LKNKZN0114565		
9)	Vehicle Type: MINIBU	S TAXI	10)	1 X 9-16 (SEATED) + 0 (STANDING)		
11)	Region: UMGUNGUN	DLOVU				
12.1	ROUTE 1 INBOUND (FORWARD) PIETERMARITZ STREE	INBOUND (FORWARD) FROM: (ORIGIN): BHAMSHELA (KPX0074)VIA: D160, MR25, P424, GREYTOWN, CHURCH, EAST, PIETERMARITZ TO (DESTINATION): PIETERMARITZ STREET RANK NO.2 PATON TO GINMAN (KPC0047). OUTBOUND (RETURN) FROM (ORIGIN): PIETERMARITZ STREET RANK NO.2 - PATON TO GINMAN (KPC0047) VIA: PIETERMARITZ, RITIEF, CHURCH,				
12.2	22068T22068T0004760	6 - BHAMSHELA TO PIETERMARITZBURG	-			
	INBOUND (FORWARD) FROM BHAMSHELA (KPX0074) TO PIETERMARITZ STREET RANK NO.2- PATON TO GINMAN (KPC0047) ROUTE: D1620, MR25, P424, MR6, BHAMBATHA (GREYTOWN), CHURCH, MASUKWANA(EAST), PIETERMARITZ					
		FROM PIETERMARITZ STREET RANK NO.2 PATON ¹ MBATHA (GREYTOWN), MR6, P424, MR25, D1620.	TO GINMA	N (KPC0047) TO BHAMSHELA (KPX0074)ROUTE: PIETERMARITZ,		
12.3	22068T22068T0004761) - BHAMSHELA TO WARTBURG				
	INBOUND FROM BHAN	ISHELA (KPX0074)TO WARTBURG RANK NO.2- OFF R	ROAD TO I	MR25 (KPX0053) ROUTE: D1620,MR25		
		RTBURG RANK NO.2- OFF ROAD TO MR25 (KPX0053)) TO BHA	MSHELA (KPX0074) ROUTE: MR25, D1620.		
12.4	22068T22068T00047612 - BHAMSHELA TO DALTON INBOUND FROM BHAMSHELA (KPX0074) TO DALTON RANK NO.2 (KPX0052) D1620, MR25, P63, P156, P342.					
	OUTBOUND FROM DA	TON RANK NO.2 (KPX0052) TO BHAMSHELA (KPX00	74) ROUT	E: 342, P156, P63, MR25, D1620.		
12.5	22068T22068T0004761	4 - BHAMSHELA TO GREYTOWN				
		/ISHELA (KPX0074) TO GREYTOWN ROUTE: D1620, M INATION): BHAMSHELA ROUTE: (MR6), P159, P342, P		P156, P342, P156, P342, P159, (MR6) OUTBOUND FROM (ORIGIN): MR25, D1620.		
12.6	22068T2202H11004761	5 - BHAMSHELA TO TONGAAT				
	INBOUND FROM BHAN	ISHELA (KPX0074) TO TONGAAT ROUTE: D1620, MR2	25, (P2-2)			
	OUTBOUND FROM TO	NGAAT TO BHAMSHELA (KPX0074) ROUTE: (P2-2), MI	R25, D162	0.		
12.7	22068T1205GJ1004761	7 - BHAMSHELA TO JOHANNESBURG (VIA MOOIR RIV	VER)			
	INBOUND: FROM BHAMSHELA (K	PX0074) TO JOHANNESBURG ROUTE: D1620, MR6, B	HAMBATH	IA (GREYTOWN), N3		
	OUTBOUND:	G TO BHAMSHELA (KPX0074) ROUTE: N3, BHAMBATI	HA (GREV	TOWN) MR6 P424 MR25 D1620		
12.8		1 - BHAMSHELA TO DURBAN	in (UITET	101111, 111110, 1 TET, 1111120, D 1020		
	INBOUND FROM BHAMSHELA (K D1620, MR25, (P2-2,P4	PX0074) TO DURBAN				
	OUTBOUND FROM DURBAN TO BE	IAMSHELA (KPX0074) ROUTE: (N2,P426,P2-2), MR25,	D1620 AL	TERNATE ROUTINGS		
12.9	22068T2206LS1004762	3 - BHAMSHELA TO DURBAN (VIA INANDA)				
	ROUTE 10 INBOUND (FORWARD) FROM (ORIGIN): BHAMSHELA (KPX0074)VIA: D1620, MR25, P102,(P100, P93, N2)TO (DESTINATION): DURBAN					

OUTBOUND (RETURN) FROM (ORIGIN): DURBAN VIA: (N2, P93, P100), P102, MR25, D1620TO (DESTINATION): BHAMSHELA (KPX0074)



LGKZNG12-2019-JUN

REGION: ALL

i	Gazette Number: LGKZNG12-2019-JUN	2)	per: APP0112507	4)
1		,		1)
	Applicant Address: PO BOX 28099	4)	OBESE 6089	3)
	MELMOTH		ILABATHINI-ULUNDI TRANS. ASSOCIATION	
	3835			
	Existing Licence Holder Address:	6)	Holder: SB NGOBESE	5)
	P.O. BOX 114 DALTON		1086	
	KWA-ZULU NATAL			
	3838			
)3000189	Operating Licence Number: LGKZN080300018	8)	on: DECEASED TRANSFER AND NEW OPERATING	7)
		•		,
	1 X 15 (SEATED) + 0 (STANDING)	10)	IIBUS	9)
			ID	11)
			51909 - ULUNDI TO DURBAN	12.1
KODWENI RAM PLAZA	ROCEED LEFT ALONG R66 UNTIL JOINING DOKODWE	R66, PF	AZA TAXI RANK JOIN PRINCESS MAGOGO ROAD AND JOI	
NI ROAD (R102) AND	STREET AND OFF-LOAD, TURN RIGHT UMNGENI ROAL	ALICÉ S	3. PROCEED ALONG N3 UNTIL DURBAN, TURN LEFT INTO	
JOIN N2 NORTH AT	, PROCEED WITH STAMFORT HILL ROAD AND TURN R 2 NORTH OR PROCEED WITH M4 NORTH AND JOIN N2	NTO N2) OSBORNE TAXI RANK (DURBAN STATION) OFF-LOAD AN (M4) NORTH COAST, TURN LEFT INTO UMHLANGA RIDGE	
	TE.	E ROUT	N. RETURN TO ULUNDI PLAZA TAXI RANK USING THE SA	
			51905 - ULUNDI TO EMPANGENI	12.2
34 AND TURN INTO	O KIND DINIZULU HIGHWAY (R66) AND JOIN R34 AND	CEED TO	AZA TAXI RANK JOIN PRINCESS MAGOGO ROAD AND PRO	
). RETURN TO ULUND	AXWELL OLD TAXI RANK LOAD AND OFF-LOAD. RETU	4 TO MA	O OK TAXI RANK, OFFLOADING AND LOADING , REJOIN F USING THE SAME ROUTE.	
			51906 - ULUNDI TO MELMOTH	12.3
34, TURN LEFT TO	FROM ULUNDI PLAZA TAXI RANK JOIN PRINCESS MAGOGO ROAD AND PROCEED TO KIND DINIZULU HIGHWAY (R66) AND JOIN R34, TU			
SAME ROUTE.	RN TO ULUNDI PLAZA TAXI RÀNK ÛSING THE SAME RO	RETUR	LEFT INTO VICTORIA STREET INTO MELMOTH TAXI RANK	
			51907 - ULUNDI TO VRYHEID	12.4
	FROM ULUNDI PLAZA TAXI RANK JOIN PRINCESS MAGOGO ROAD AND PROCEED TO KIND DINIZULU HIGHWAY (R66). TURN LEFT INTO R.			
			THE ROAD INTO VRYHEID AND JOIN CHURCH STREET IN	
STRETCH CRESCENT STREET DIRECT TO THE RAILWAY STATION TAXI RANK. RETURN TO ULUNDI PLAZA TAXI RANK USING THE SAME ROUTE. 2206YH22076I10051908 - ULUNDI TO NONGOMA				12.5
				12.0
O R66 AND PROCEED			AZA TAXI RANK JOIN PRINCESS MAGOGO ROAD AND PR FF-LOAD AND LOAD. RETURN TO ULUNDI PLAZA TAXI RA	
	4 0, 1.00 · E.		051910 - ULUNDI TO MANDINI	12.6
IT DAGGING	DOGET UNITE IONING DAGS AND TURN BIGUT DAGS	Doo Dr		
			AZA TAXI RANK JOIN PRINCESS MAGOGO ROAD AND JOI JRN RIGHT INTO MANDINI ROAD AND PROCEED TO MANI	
			51912 - ULUNDI TO JOHANNESBURG	12.7
N11 NORTH TO R23	OUTH, PROCEED AND JOIN R34 NORTH, JOIN N11 NOF	R66 SO	AZA TAXI RANK JOIN PRINCESS MAGOGO ROAD AND JOI	
PASSING VOLKRUST AND JOIN N3 NORTH AND TURN LEFT INTO VOSLOORUS TAXI RANK, OFFLOAD AND REJOIN N3 NORTH. JOIN M1 NORTH INTO M2 EAST TURNING INTO RISSIK STREET PROCEED AND TURN RIGHT INTO DEVILLIERS STREET AND TURN LEFT INTO WANDERERS STREET, PARK CITY				
STREET, PARK CITY			OAD AND LOAD. RETURN TO ULUNDI PLAZA TAXI RANK	
			951913 - ULUNDI TO NKANDLA	12.8
NKANDLA ROAD AND			AZA TAXI RANK JOIN PRINCESS MAGOGO ROAD AND JOI	
	AZA TAXI HANK USING THE SAME ROUTE.	INDI PLA	ANDLA TAXI RANK, OFF-LOAD AND LOAD. RETURN TO UL	12.0
				12.9
			AZA TAXI RANK JOIN PRINCESS MAGOGO ROAD AND JOI	
USING THE SAME	NETUNIN DACK TO ULUNUI PLAZA TAXI KANK USING	LUAD.	LED ALONG HOO TO NOUTHU TAXI HANK, OFF-LOAD ANI	
	OUTH AND JOIN R68 TO BABANANGO, OFF-LOAD AT B.	R66 SO	051915 - ULUNDI TO NQUTHU VIA BABANANGO	12.9



LGKZNG12-2019-JUN

REGION: ALL

1)	Application Number: APP0112508	2)	Gazette Number: LGKZNG12-2019-JUN
3)	Applicant: MS SITHOLE ID NO. 6301035959085 Association: MAHLABATHINI-ULUNDI TRANS. ASSOCIATION	4)	Applicant Address: PO BOX 173 MAHLABATHINI 3865
5)	Existing Licence Holder: NOT APPLICABLE ID NO. NOT APPLICABLE	6)	Existing Licence Holder Address: NOT APPLICABLE
7)	Type of application: NEW OPERATING LICENCE	8)	Operating Licence Number: LGKZN0803000062
9)	Vehicle Type: MINIBUS	10)	1 X 15 (SEATED) + 0 (STANDING)
11)	Region: ZULULAND		
12.1	2206YH21004R10051909 - ULUNDI TO DURBAN		
	FROM ULUNDI PLAZA TAXI RANK JOIN PRINCESS MAGOGO ROAD AND STRAIGHT INTO N3. PROCEED ALONG N3 UNTIL DURBAN, TURN LEFT I TURN RIGHT INTO OSBORNE TAXI RANK (DURBAN STATION) OFF-LOAL ARGYLE STREET (M4) NORTH COAST, TURN LEFT INTO UMHLANGA RIE BALLITO JUNCTION. RETURN TO ULUNDI PLAZA TAXI RANK USING THE	NTO ALICE S O AND LOAD, OGE INTO N2	TREET AND OFF-LOAD, TURN RIGHT UMNGENI ROAD (R102) AND PROCEED WITH STAMFORT HILL ROAD AND TURN RIGHT INTO NORTH OR PROCEED WITH M4 NORTH AND JOIN N2 NORTH AT
12.2	2206YH2207XJ10051905 - ULUNDI TO EMPANGENI		
	FROM ULUNDI PLAZA TAXI RANK JOIN PRINCESS MAGOGO ROAD AND BIYELA STREET TO OK TAXI RANK, OFFLOADING AND LOADING , REJO PLAZA TAXI RANK USING THE SAME ROUTE.		
12.3	2206YH2206Y410051906 - ULUNDI TO MELMOTH		
	FROM ULUNDI PLAZA TAXI RANK JOIN PRINCESS MAGOGO ROAD AND MELMOTH, TURN LEFT INTO VICTORIA STREET INTO MELMOTH TAXI R.	PROCEED TO ANK. RETUR	O KIND DINIZULU HIGHWAY (R66) AND JOIN R34, TURN LEFT TO N TO ULUNDI PLAZA TAXI RANK USING THE SAME ROUTE.
12.4	2206YH2207J510051907 - ULUNDI TO VRYHEID		
	FROM ULUNDI PLAZA TAXI RANK JOIN PRINCESS MAGOGO ROAD AND PROCEED ALONG THE ROAD INTO VRYHEID AND JOIN CHURCH STREE STRETCH CRESCENT STREET DIRECT TO THE RAILWAY STATION TAXI	T INTO VRYI	HEID PLAZA TAXI RANK, OFF-LOÁD AND LOAD. PROCEED TO
12.5	2206YH22076I10051908 - ULUNDI TO NONGOMA		
	FROM ULUNDI PLAZA TAXI RANK JOIN PRINCESS MAGOGO ROAD AND TO NONGOMA, OFF-LOAD AND LOAD. RETURN TO ULUNDI PLAZA TAXI		
12.6	2206YH2209QU10051910 - ULUNDI TO MANDINI		
	FROM ULUNDI PLAZA TAXI RANK JOIN PRINCESS MAGOGO ROAD AND GINGINDLOVU, TURN RIGHT INTO MANDINI ROAD AND PROCEED TO M SAME ROUTE.		
12.7	2206YH11008Z10051912 - ULUNDI TO JOHANNESBURG		
	FROM ULUNDI PLAZA TAXI RANK JOIN PRINCESS MAGOGO ROAD AND PASSING VOLKRUST AND JOIN N3 NORTH AND TURN LEFT INTO VOSLU EAST TURNING INTO RISSIK STREET PROCEED AND TURN RIGHT INTO TAXI RANK, OFF-LOAD AND LOAD. RETURN TO ULUNDI PLAZA TAXI RA	OORUS TAXI D DEVILLIERS	RANK, OFFLOAD AND REJOIN N3 NORTH. JOIN M1 NORTH INTO M2 S STREET AND TURN LEFT INTO WANDERERS STREET, PARK CITY
12.8	2206YH2207EP10051913 - ULUNDI TO NKANDLA		
	FROM ULUNDI PLAZA TAXI RANK JOIN PRINCESS MAGOGO ROAD AND PROCEED TO NKANDLA TAXI RANK, OFF-LOAD AND LOAD. RETURN TO		
12.9	2206YH2206YH00051915 - ULUNDI TO NQUTHU VIA BABANANGO		
	FROM ULUNDI PLAZA TAXI RANK JOIN PRINCESS MAGOGO ROAD AND TAXI RANK. PROCEED ALONG R68 TO NQUTHU TAXI RANK, OFF-LOAD ROUTE.		



LGKZNG12-2019-JUN REGION: ALL

1)	Application Number: APP0112509	2)	Gazette Number: LGKZNG12-2019-JUN	
3)	Applicant: ME NGOBESE ID NO. 6810265496089 Association: MAHLABATHINI-ULUNDI TRANS. ASSOCIATION	4)	Applicant Address: PO BOX 28099 MELMOTH 3835	
5)	Existing Licence Holder: SB NGOBESE ID NO. 4104035261086	6)	Existing Licence Holder Address: 208 JEPPE AND VONWEILIG STREET JOHANNESBURG JOHANNESBURG KWA-ZULU NATAL 2001	
7)	Type of application: DECEASED TRANSFER	8)	Operating Licence Number: LKNKZN0118149	
9)	Vehicle Type: NOT AVAILABLE	10)	1 X 14 (SEATED) + 0 (STANDING)	
11)	Region: ZULULAND			
12.1	2206YH2207XJ10051905 - ULUNDI TO EMPANGENI			
	FROM ULUNDI PLAZA TAXI RANK JOIN PRINCESS MAGOGO ROAD AND PR BIYELA STREET TO OK TAXI RANK, OFFLOADING AND LOADING , REJOIN F PLAZA TAXI RANK USING THE SAME ROUTE.			
12.2	2206YH2206Y410051906 - ULUNDI TO MELMOTH			
	FROM ULUNDI PLAZA TAXI RANK JOIN PRINCESS MAGOGO ROAD AND PR MELMOTH, TURN LEFT INTO VICTORIA STREET INTO MELMOTH TAXI RANI			
12.3	2206YH2207J510051907 - ULUNDI TO VRYHEID			
	FROM ULUNDI PLAZA TAXI RANK JOIN PRINCESS MAGOGO ROAD AND PR PROCEED ALONG THE ROAD INTO VRYHEID AND JOIN CHURCH STREET II STRETCH CRESCENT STREET DIRECT TO THE RAILWAY STATION TAXI RA	NTO VRYI	HEID PLAZA TAXI RANK, OFF-LOAD AND LOAD. PROCEED TO	
12.4	2206YH22076I10051908 - ULUNDI TO NONGOMA			
	FROM ULUNDI PLAZA TAXI RANK JOIN PRINCESS MAGOGO ROAD AND PROCEED TO KIND DINIZULU HIGHWAY, TURN RIGHT INTO R66 AND PROCEED TO NONGOMA, OFF-LOAD AND LOAD. RETURN TO ULUNDI PLAZA TAXI RANK USING THE SAME ROUTE.			
12.5	2206YH21004R10051909 - ULUNDI TO DURBAN			
	FROM ULUNDI PLAZA TAXI RANK JOIN PRINCESS MAGOGO ROAD AND JOIN R66, PROCEED LEFT ALONG R66 UNTIL JOINING DOKODWENI RAM PLAZA STRAIGHT INTO N3. PROCEED ALONG N3 UNTIL DURBAN, TURN LEFT INTO ALICE STREET AND OFF-LOAD, TURN RIGHT UMNGENI ROAD (R102) AND TURN RIGHT INTO OSBORNE TAXI RANK (DURBAN STATION) OFF-LOAD AND LOAD, PROCEED WITH STAMFORT HILL ROAD AND TURN RIGHT INTO ARGYLE STREET (M4) NORTH COAST, TURN LEFT INTO UMHLANGA RIDGE INTO N2 NORTH OR PROCEED WITH M4 NORTH AND JOIN N2 NORTH AT BALLITO JUNCTION. RETURN TO ULUNDI PLAZA TAXI RANK USING THE SAME ROUTE.			
12.6	2206YH2209QU10051910 - ULUNDI TO MANDINI			
	FROM ULUNDI PLAZA TAXI RANK JOIN PRINCESS MAGOGO ROAD AND JOIN R66, PROCEED UNTIL JOINING R102 AND TURN RIGHT PASSING GINGINDLOVU, TURN RIGHT INTO MANDINI ROAD AND PROCEED TO MANDINI PLAZA TAXI RANK. RETURN TO ULUNDI PLAZA TAXI RANK USING THE SAME ROUTE.			
12.7	2206YH2207EP10051913 - ULUNDI TO NKANDLA			
	FROM ULUNDI PLAZA TAXI RANK JOIN PRINCESS MAGOGO ROAD AND JOIN R66 SOUTH AND JOIN R68 NORTH. TURN LEFT INTO NKANDLA ROAD AND PROCEED TO NKANDLA TAXI RANK, OFF-LOAD AND LOAD. RETURN TO ULUNDI PLAZA TAXI RANK USING THE SAME ROUTE.			
12.8	2206YH2206YH00051915 - ULUNDI TO NQUTHU VIA BABANANGO			
	FROM ULUNDI PLAZA TAXI RANK JOIN PRINCESS MAGOGO ROAD AND JOIN R66 SOUTH AND JOIN R68 TO BABANANGO, OFF-LOAD AT BABANANGO TAXI RANK. PROCEED ALONG R68 TO NQUTHU TAXI RANK, OFF-LOAD AND LOAD. RETURN BACK TO ULUNDI PLAZA TAXI RANK USING THE SAME ROUTE.			
12.9	2206YH2206YH00051917 - CHARTER SERVICE			
	FROM MAHLABATHINI ULUNDI TAXI RANK TO POINTS WITHIN KZN PROVIN	ICE ONLY	NO PICKING UP OR SETTING DOWN OF PASSENGERS.	



LGKZNG12-2019-JUN

REGION: ALL

1) Application Number: APP0112512

3) Applicant: ME NGOBESE ID NO. 6810265496089

ID NO. 6810265496089 Association: MAHLABATHINI-ULUNDI TRANS. ASSOCIATION

5) Existing Licence Holder: SB NGOBESE

ID NO. 4104035261086

2) Gazette Number: LGKZNG12-2019-JUN

4) Applicant Address: PO BOX28099 MELMOTH 3835

6) Existing Licence Holder Address: 208 JEPPE AND VONWEILIG STREET

JOHANNESBURG JOHANNESBURG KWA-ZULU NATAL

200

8) Operating Licence Number: LKNKZN0112332

10) 1 X 15 (SEATED) + 0 (STANDING)

11) Region: ZULULAND

7)

9)

12.1 2206YH21004R10051909 - ULUNDI TO DURBAN

Vehicle Type: NOT AVAILABLE

Type of application: DECEASED TRANSFER

FROM ULUNDI PLAZA TAXI RANK JOIN PRINCESS MAGOGO ROAD AND JOIN R66, PROCEED LEFT ALONG R66 UNTIL JOINING DOKODWENI RAM PLAZA STRAIGHT INTO N3. PROCEED ALONG N3 UNTIL DURBAN, TURN LEFT INTO ALICE STREET AND OFF-LOAD, TURN RIGHT UMNGENI ROAD (R102) AND TURN RIGHT INTO OSBORNE TAXI RANK (DURBAN STATION) OFF-LOAD AND LOAD, PROCEED WITH STAMFORT HILL ROAD AND TURN RIGHT INTO ARGYLE STREET (MAY) NORTH COAST, TURN LEFT INTO UMHLANGA RIDGE INTO N2 NORTH OR PROCEED WITH M4 NORTH AND JOIN N2 NORTH AT BALLITO JUNCTION. RETURN TO ULUNDI PLAZA TAXI RANK USING THE SAME ROUTE.

12.2 2206YH2206YH00051917 - CHARTER SERVICE

FROM MAHLABATHINI ULUNDI TAXI RANK TO POINTS WITHIN KZN PROVINCE ONLY. NO PICKING UP OR SETTING DOWN OF PASSENGERS.

CONTINUES ON PAGE 130 - PART 2



KwaZulu-Natal Province KwaZulu-Natal Province Isifundazwe saKwaZulu-Natali

Provincial Gazette • Provinsiale Koerant • Igazethi Yesifundazwe

(Registered at the post office as a newspaper) • (As 'n nuusblad by die poskantoor geregistreer) (Irejistiwee njengephephandaba eposihhovisi)

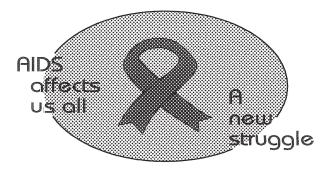
PIETERMARITZBURG

Vol. 13

11 JULY 2019 11 JULIE 2019 11 KUNTULIKAZI 2019 No. 2099

Part 2 of 2

We all have the power to prevent AIDS



Prevention is the cure

AIDS HEWUNE

0800 012 322

DEPARTMENT OF HEALTH

N.B. The Government Printing Works will not be held responsible for the quality of "Hard Copies" or "Electronic Files" submitted for publication purposes







LGKZNG12-2019-JUN

REGION: ALL

Application Number: APP0112515 Gazette Number: LGKZNG12-2019-JUN 1) 2) Applicant: SS MBATHA 3) 4) Applicant Address: ID NO. 7304070812085 PO BOX 103 Association: MAHLABATHINI-ULUNDI TRANS, ASSOCIATION ULUNDI. 3866 Existing Licence Holder: M MBATHA **Existing Licence Holder Address:** 5) ID NO. 5203225545081 P. O. BOX 103 **CEZA** Type of application: DECEASED TRANSFER Operating Licence Number: LGKZN0803000771 7) 8) Vehicle Type: MINIBUS 1 X 15 (SEATED) + 0 (STANDING) 9) 10) Region: ZULULAND 11) 12.1 2206YH21004R10051909 - ULUNDI TO DURBAN FROM ULUNDI PLAZA TAXI RANK JOIN PRINCESS MAGOGO ROAD AND JOIN R66, PROCEED LEFT ALONG R66 UNTIL JOINING DOKODWENI RAM PLAZA STRAIGHT INTO N3. PROCEED ALONG N3 UNTIL DURBAN, TURN LEFT INTO ALICE STREET AND OFF-LOAD, TURN RIGHT UMNGENI ROAD (F102) AND TURN RIGHT INTO OSBORNE TAXI RANK (DURBAN STATION) OFF-LOAD AND LOAD, PROCEED WITH STAMFORT HILL ROAD AND TURN RIGHT INTO ARGYLE STREET (M4) NORTH COAST, TURN LEFT INTO UMHLANGA RIDGE INTO N2 NORTH OR PROCEED WITH M4 NORTH AND JOIN N2 NORTH AT BALLITO JUNCTION. RETURN TO ULUNDI PLAZA TAXI RANK USING THE SAME ROUTE. 12.2 2206YH2207XJ10051905 - ULUNDI TO EMPANGENI FROM ULUNDI PLAZA TAXI RANK JOIN PRINCESS MAGOGO ROAD AND PROCEED TO KIND DINIZULU HIGHWAY (R66) AND JOIN R34 AND TURN INTO BIYELA STREET TO OK TAXI RANK, OFFLOADING AND LOADING , REJOIN R34 TO MAXWELL OLD TAXI RANK LOAD AND OFF-LOAD. RETURN TO ULUNDI PLAZA TAXI RANK USING THE SAME ROUTE. 12.3 2206YH2206Y410051906 - ULUNDI TO MELMOTH FROM ULUNDI PLAZA TAXI RANK JOIN PRINCESS MAGOGO ROAD AND PROCEED TO KIND DINIZULU HIGHWAY (R66) AND JOIN R34, TURN LEFT TO MELMOTH, TURN LEFT INTO VICTORIA STREET INTO MELMOTH TAXI RANK. RETURN TO ULUNDI PLAZA TAXI RÀNK ÚSING THE SAME ROUTE 12.4 2206YH2207,I510051907 - ULUNDI TO VRYHFID FROM ULUNDI PLAZA TAXI RANK JOIN PRINCESS MAGOGO ROAD AND PROCEED TO KIND DINIZULU HIGHWAY (R66). TURN LEFT INTO R34 AND PROCEED ALONG THE ROAD INTO VRYHEID AND JOIN CHURCH STREET INTO VRYHEID PLAZA TAXI RANK, OFF-LOAD AND LOAD. PROCEED TO STRETCH CRESCENT STREET DIRECT TO THE RAILWAY STATION TAXI RANK. RETURN TO ULUNDI PLAZA TAXI RANK USING THE SAME ROUTE. 2206YH22076I10051908 - ULUNDI TO NONGOMA FROM ULUNDI PLAZA TAXI RANK JOIN PRINCESS MAGOGO ROAD AND PROCEED TO KIND DINIZULU HIGHWAY, TURN RIGHT INTO R66 AND PROCEED TO NONGOMA, OFF-LOAD AND LOAD. RETURN TO ULUNDI PLAZA TAXI RANK USING THE SAME ROUTE. 2206YH2209QU10051910 - ULUNDI TO MANDIN 12.6 FROM ULUNDI PLAZA TAXI RANK JOIN PRINCESS MAGOGO ROAD AND JOIN R66, PROCEED UNTIL JOINING R102 AND TURN RIGHT PASSING GINGINDLOVU, TURN RIGHT INTO MANDINI ROAD AND PROCEED TO MANDINI PLAZA TAXI RANK. RETURN TO ULUNDI PLAZA TAXI RANK USING THE 12.7 2206YH11008Z10051912 - ULUNDI TO JOHANNESBURG FROM ULUNDI PLAZA TAXI RANK JOIN PRINCESS MAGOGO ROAD AND JOIN R66 SOUTH, PROCEED AND JOIN R34 NORTH, JOIN N11 NORTH TO R23
PASSING VOLKRUST AND JOIN N3 NORTH AND TURN LEFT INTO VOSLOORUS TAXI RANK, OFFLOAD AND REJOIN N3 NORTH. JOIN M1 NORTH INTO M2
EAST TURNING INTO RISSIK STREET PROCEED AND TURN RIGHT INTO DEVILLIERS STREET AND TURN LEFT INTO WANDERERS STREET, PARK CITY
TAXI RANK, OFF-LOAD AND LOAD. RETURN TO ULUNDI PLAZA TAXI RANK USING THE SAME ROUTE. 12.8 2206YH2207FP10051913 - ULUNDI TO NKANDI A FROM ULUNDI PLAZA TAXI RANK JOIN PRINCESS MAGOGO ROAD AND JOIN R66 SOUTH AND JOIN R68 NORTH. TURN LEFT INTO NKANDLA ROAD AND PROCEED TO NKANDLA TAXI RANK, OFF-LOAD AND LOAD. RETURN TO ULUNDI PLAZA TAXI RANK USING THE SAME ROUTE. 12.9 2206YH2206YH00051915 - ULUNDI TO NQUTHU VIA BABANANGO

FROM ULUNDI PLAZA TAXI RANK JOIN PRINCESS MAGOGO ROAD AND JOIN R66 SOUTH AND JOIN R68 TO BABANANGO, OFF-LOAD AT BABANANGO TAXI RANK. PROCEED ALONG R68 TO NQUTHU TAXI RANK, OFF-LOAD AND LOAD. RETURN BACK TO ULUNDI PLAZA TAXI RANK USING THE SAME



LGKZNG12-2019-JUN

REGION: ALL

	Province of Kwazulu-Natal			
1)	Application Number: APP0112518	2)	Gazette Number: LGKZNG12-2019-JUN	
3)	Applicant: SS MBATHA ID NO. 7304070812085 Association: MAHLABATHINI-ULUNDI TRANS. ASSOCIATION	4)	Applicant Address: PO BOX 103 ULUNDI 3866	
5)	Existing Licence Holder: M MBATHA ID NO. 5203225545081	6)	Existing Licence Holder Address: MAHLABATHINI ULUNDI ULUNDI KWA-ZULU NATAL 3838	
7)	Type of application: DECEASED TRANSFER AND NEW OPERATING LICENCE	8)	Operating Licence Number: LKNKZN0121888	
9)	Vehicle Type: MINIBUS	10)	1 X 14 (SEATED) + 0 (STANDING)	
11)	Region: ZULULAND			
12.1	2206YH2207XJ10051905 - ULUNDI TO EMPANGENI			
	FROM ULUNDI PLAZA TAXI RANK JOIN PRINCESS MAGOGO ROAD AND PROBIYELA STREET TO OK TAXI RANK, OFFLOADING AND LOADING , REJOIN REPLAZA TAXI RANK USING THE SAME ROUTE.			
12.2	2206YH2206Y410051906 - ULUNDI TO MELMOTH			
	FROM ULUNDI PLAZA TAXI RANK JOIN PRINCESS MAGOGO ROAD AND PRO MELMOTH, TURN LEFT INTO VICTORIA STREET INTO MELMOTH TAXI RANK.			
12.3	2206YH2207J510051907 - ULUNDI TO VRYHEID			
	FROM ULUNDI PLAZA TAXI RANK JOIN PRINCESS MAGOGO ROAD AND PROPROCEED ALONG THE ROAD INTO VRYHEID AND JOIN CHURCH STREET IN STRETCH CRESCENT STREET DIRECT TO THE RAILWAY STATION TAXI RAN	TO VRY	HEID PLAZA TAXI RANK, OFF-LOAD AND LOAD. PROCEED TO	
12.4	2206YH22076I10051908 - ULUNDI TO NONGOMA			
	FROM ULUNDI PLAZA TAXI RANK JOIN PRINCESS MAGOGO ROAD AND PRO TO NONGOMA, OFF-LOAD AND LOAD. RETURN TO ULUNDI PLAZA TAXI RAN			
12.5	2206YH21004R10051909 - ULUNDI TO DURBAN			
	FROM ULUNDI PLAZA TAXI RANK JOIN PRINCESS MAGOGO ROAD AND JOIN R66, PROCEED LEFT ALONG R66 UNTIL JOINING DOKODWENI RAM PLAZA STRAIGHT INTO N3. PROCEED ALONG N3 UNTIL DURBAN, TURN LEFT INTO ALICE STREET AND OFF-LOAD, TURN RIGHT UMNGENI ROAD (R102) AND TURN RIGHT INTO OSBORNE TAXI RANK (DURBAN STATION) OFF-LOAD AND LOAD, PROCEED WITH STAMFORT HILL ROAD AND TURN RIGHT INTO ARGYLE STREET (M4) NORTH COAST, TURN LEFT INTO UMHLANGA RIDGE INTO N2 NORTH OR PROCEED WITH M4 NORTH AND JOIN N2 NORTH AT BALLITO JUNCTION. RETURN TO ULUNDI PLAZA TAXI RANK USING THE SAME ROUTE.			
12.6	2206YH2209QU10051910 - ULUNDI TO MANDINI			
	FROM ULUNDI PLAZA TAXI RANK JOIN PRINCESS MAGOGO ROAD AND JOIN GINGINDLOVU, TURN RIGHT INTO MANDINI ROAD AND PROCEED TO MAND SAME ROUTE.			
12.7	2206YH11008Z10051912 - ULUNDI TO JOHANNESBURG			
	FROM ULUNDI PLAZA TAXI RANK JOIN PRINCESS MAGOGO ROAD AND JOIN PASSING VOLKRUST AND JOIN N3 NORTH AND TURN LEFT INTO VOSLOOR EAST TURNING INTO RISSIK STREET PROCEED AND TURN RIGHT INTO DE TAXI RANK, OFF-LOAD AND LOAD. RETURN TO ULUNDI PLAZA TAXI RANK U	US TAXI VILLIER	RANK, OFFLOAD AND REJOIN N3 NORTH. JOIN M1 NORTH INTO M3 S STREET AND TURN LEFT INTO WANDERERS STREET, PARK CITY	
12.8	2206YH2207EP10051913 - ULUNDI TO NKANDLA			
	FROM ULUNDI PLAZA TAXI RANK JOIN PRINCESS MAGOGO ROAD AND JOIN PROCEED TO NKANDLA TAXI RANK, OFF-LOAD AND LOAD. RETURN TO ULI			
12.9	2206YH2206YH00051915 - ULUNDI TO NQUTHU VIA BABANANGO			
	FROM ULUNDI PLAZA TAXI RANK JOIN PRINCESS MAGOGO ROAD AND JOIN TAXI RANK. PROCEED ALONG R68 TO NQUTHU TAXI RANK, OFF-LOAD AND ROUTE.			

12.4



2207I02207GY10052181 - MONDLO TO NQUTU

GAZETTE

LGKZNG12-2019-JUN

REGION: ALL

1)	Application Number: APP0112529	2)	Gazette Number: LGKZNG12-2019-JUN
3)	Applicant: AMP BUTHELEZI ID NO. 7006145498085 Association: MONDLO & DISTRICT TAXI OWNERS ASSOCIATION	4)	Applicant Address: PO. BOX 689 EMONDLO 3105
5)	Existing Licence Holder: PJ NXUMALO ID NO. 6204130638085	6)	Existing Licence Holder Address: P.O BOX 874 MONDLO
			3105
7)	Type of application: NORMAL TRANSFER	8)	Operating Licence Number: LGKZN0803000909
9)	Vehicle Type: MINIBUS	10)	1 X 15 (SEATED) + 0 (STANDING)
11)	Region: ZULULAND		
12.1	2207I02207J500052179 - MONDLO TO VRYHEID		
	STARTING POINT: MONDLO TAXI RANK, TURN RIGHT TO 3RD AVENUE, PRI TURN RIGHT TO CRESCENT STREET, PASS MPOFINI SECONDARY SCHOO PASSENGERS TO MASONS STREET, EAST STREET, HIGH STREET, PRESIDE EMNET STREET, PARK STREET, EDWARD STREET, BACK TO CHURCH STE SECOND ROUTE ENTERING VRYHEID, FROM R34, PASS LAKE SIDE, PROCIBOREN, MARKET STREET, UTRECHT TO VRYHEID HOSPITAL AND PRISON, STREET, LANDROS STREET, LEFT TO UTRECHT STREET, RIGHT SHOPRITI	L, PASS V DENT STR REET AND EEDED TO , BACK TO	(RYHEID STATION, PROCEED TO CHURCH STREET, DELIVERING EET, LANDROS STREET, DEPUTASIE STREET, WEST STREET, CROSS UTRECHT STREET, TURN RIGHT TO SHOPRITE TAXI RANK, D EAST CROSS SOUTH STREET, UITLANDER, HEREN, AFRIKANER, D EAST STREET, TURN RIGHT TO HLOBANE STREET, SMALL
12.2	2207I02207J500052184 - MONDLO TO MHLONGO FARM		
	FROM MONDLO TAXI RANK, PICK UP PASSENGERS, TURN RIGHT TO 3RD / D238, CONTINUE TO MHLONGO FARM TAXI RANK, OFF LOAD AND LOAD P/		
12.3	2207I02207I000052186 - MONDLO TO MVUNYANE		
	FROM MONDLO TAXI RANK, LOAD PASSENGERS, RIGHT TO 3RD AVENUE, D1303, TURN RIGHT TO D1309, LEFT A3470 TO MVUNYANE, OFF LOAD AND ROUTES.		

STARTING POINT: MONDLO TAXI RANK, LEFT TO 3RD AVENUE TO GOBINSIMBI, PROCEED TO P258, PASS KWAMANYATHI BOTTLE STORE, PASS NTABABOMVU, TURN LEFT TO P54, PROCEED TO NQUTU, TURN LEFT TO TAXI RANK, RETURN BACK WITH PASSENGERS THE SAME ROUTE.



LGKZNG12-2019-JUN

REGION: ALL

Application Number: APP0112557 1)

Applicant: ME MTOLO 3) ID NO. 7212055738086 Association: NOT AVAILABLE

Gazette Number: LGKZNG12-2019-JUN 2)

Applicant Address: 4) P.O. BOX 73 RICHMOND KWAZULU-NATAL

Existing Licence Holder: NOT APPLICABLE 5)

ID NO. NOT APPLICABLE

9)

11)

Existing Licence Holder Address: 6)

NOT APPLICABLE

Operating Licence Number: NOTAVAILABLE

Type of application: NEW OPERATING LICENCE 7)

8) Vehicle Type: OTHER 10) 1 X 0 (SEATED) Region: UMGUNGUNDLOVU

12.1 KZPRERC2787720 - SCHOLARS AND THEIR PERSONAL EFFECTS:

76 FIELDEN STREET, RICHMOND TO HEATHER SECONDARY SCHOOL
FROM 76 FIELDEN STREET, RICHMOND TO HEATHER SECONDARY SCHOOL
FROM 76 FIELDEN STREET, RICHMOND, TURN LEFT ON TO BENJAMIN STREET, HEAD WEST ON SHEPSTONE STREET TOWARDS CHILLY STREET,
TURN LEFT TO HELLA HELLA ROAD, TURN LEFT TO NDALENI RINGINI, PICK UP FROM RINGINI NDALENI COME DOWN STRAIGHT TO JUNCTION CIRCLE
AND PICK. PICK UP AT MAGODA HOUSE NO.1103, COME PAST NDABIKHONA HIGH SCHOOL, PICK UP AT HOUSE NO.1240 SGCAKINI ROAD, TURN LEFT
AT TRAFFIG JUNCTION TO NDALENI AREA, PICK UP SCHOLARS AT HOUSE NO.2215 AND COME BACK THE SAME WAY TO RICHMOND VILLAGE, TAKE AT TRAFFIC JUNCTION TO NDALENI AREA, PICK UP SCHOLARS AT HOUSE NO.2215 AND COME BACK THE SAME WAY TO RICHMOND VILLAGE, TAKE YOUR SECOND RIGHT TURN TO HIGH STREET, PICK UP AT HOUSE NO.103, CONTINUE STRAIGHT ON TO 25 HARDING STREET AND PICK UP 6 SCHOLARS. TURN LEFT ON TO HOUSE NO.67 CAMPBELL STREET, PICK UP AND TURN ON TO NELSON STREET, HOUSE NO.55, AND TURN LEFT TO HARDING STREET. FROM HARDING STREET TURN RIGHT ON TO CHILLEY STREET, PROCEED TO DURBAN ROAD, TURN LEFT TOWARDS R56 FOR 35KM, DROP OFF AT GIRLS HIGH SCHOOL, TURN LEFT TO COLLAGE ROAD DROP OFF KIDS AT NO.51 COLLEGE ROAD, PIETERMARITZBURG, PROCEED TO PRINCESS ELIZABETH DRIVE, TURN LEFT ONTO ALEXANDRA ROAD, DROP OFF KIDS, HEAD NORTH ON ALEXANDRA RD, R103/R56 USE THE LEFT 2 LANES TO TURN LEFT ON TO CHIEF ALBERT LUTHULI STREET (R103) FOR 42KM SLIGHT RIGHT ON TO HENFLERSON ROAD, TURN RIGHT ONTO CARTER DRIVER AND DROP OFF CHILDREN AT NO.22 CARTER DRIVE, ATHLONE. TURN RIGHT ONTO MONTGOMERY DRIVE FOR 350M TURN RIGHT ONTO TOWN BUSH ROAD, SLIGHT LEFT TOWARDS ARMITAGE ROAD, AT THE ROUND-ABOUT, TAKE THE SECOND EXIT ONTO THE N3 RAMP TO DURBAN, USE THE LEFT 2 LANES TO TAKE EXIT AT R33/M70 TOWARD CHURCH STREEUGREYTOWN ROAD, TURN LEFT ONTO DR CHOTA MOTALA ROAD, FOR 1.5KM TURN LEFT ONTO MYSOR ROAD, TURN RIGHT ONTO BOMBAY ROAD, TURN RIGHT ONTO HEATHER ROAD, DROP OFF AT NO.27 HEATHER ROAD (HEATHER SECONDARY SCHOOL). COME BACK STRAIGHT THE SAME ROUTE TO THE HOLDING AREA AT THE CORNER OF PIETERMARITZBURG AND WEST STREET, PIETERMARITZBURG. FROM 144930 DRIVE STRAIGHT TO HEATHER SECONDARY SCHOOL). COME BACK STRAIGHT THE SAME ROUTE TO THE HOLDING AREA AT THE CORNER OF PIETERMARITZBURG AND WEST STREET, PIETERMARITZBURG. FROM 144930 DRIVE STRAIGHT TO HEATHER SECONDARY SCHOOL). COME BACK STRAIGHT THE SAME ROUTE TO THE HOLDING AREA AT THE CORNER OF PIETERMARITZBURG AND WEST STREET, PIETERMARITZBURG. FROM 144930 DRIVE STRAIGHT TO HEATHER SECONDARY SCHOOL). AND FOLLARS BACK TO RICHMOND. BACK TO RICHMOND.



LGKZNG12-2019-JUN

REGION: ALL

Application Number: APP0112558 1)

Applicant: ZS NXELE 3) ID NO. 6607080493089

Association: MAFUNZE MPUMUZA INADI INCWADI T.O.A

Existing Licence Holder: NOT APPLICABLE 5)

ID NO. NOT APPLICABLE

Type of application: NEW OPERATING LICENCE 7)

9) Vehicle Type: MINIBUS

Region: UMGUNGUNDLOVU 11)

Gazette Number: LGKZNG12-2019-JUN 2)

4) Applicant Address: PO BOX12557 FLANDSKOP KWA-ZULU NATAL

6) **Existing Licence Holder Address:**

NOT APPLICABLE

Operating Licence Number: LGKZN0403001525 8)

10) 1 X 15 (SEATED) + 0 (STANDING)

12.1 22068T22068T00053561 - DINDI TO PIETERMARITZBURG

INBOUND: FROM DINDI TERMINUS – D1126 (KPV0068) TO EAST STREET CLINIC RANK – EAST OFF BOOM (KPC0084). ROUTE: D1126, MR7, MOSES MABHIDA (EDENDALE), LANGALIBALELE (LONGMARKET), RETIEF, HOOSEN HAFFEJEE (BERG), MASUKWANA (EAST).

OUTBOUND: FROM EAST STREET CLINIC RANK - EAST OFF BOOM (KPC0084) TO DINDI TERMINUS - (KPV0068) ROUTE: MASUKWANA (EAST), BOON, PINE, MOSES MABHIDA (EDENDALE), MR7, D1126.

ALTERNATIVE ROUTINGS

NONE

RESTRICTION

NONE

SPECIAL CONDITIONS

NONE

DISPUTES AGAINST MAFUNZE, MPUMUZA, INADI, INCWADI TAXI ASSOCIATION

NONE

12.2 22068T22068T00053563 - ELANDSKOP TO PIETERMARITZBURG

> INBOUND: FROM ELANDSKOP - ZONDI STORE TAXI TERMINUS MR7/ D1123 (KPV0023) TO BERG STREET RANK - BELOW EAST (KPC0028). ROUTE: D1122, MR7, MOSES MABHIDA (EDENDALE), LANGALIBALELE (LONGMARKET), RETIEF, HOOSEN HAFFEJEE (BERG).

OUTBOUND: FROM EAST STREET RANK NO.5 - BELOW EAST (KPC0028) TO ELANDSKOP - ZONDI STORE TAXI TERMINUS MR &/D1122(KPV0023). ROUTE: HOOSEN HAFFEJEE (BERG), MASUKWANA (EAST), BOOM, PIETERMARITZ, PINE, MOSES MABHIDA (EDENDALE), MR7, D1122. ALTERNATIVE ROUTINGS. NONE.

RESTRICTION.

NONE.

SPECIAL CONDITIONS

DISPUTES AGAINST MAFUNZE, MPUMUZA, INADI, INCWADI TAXI ASSOCIATION

12.3 22068T22068T00053559 - MAGWAGWA TO PIETERMARITZBURG

> INBOUND: FROM MAGWAGWA TERMINUS - P390 (KPV0016). ROUTE: VIA P390, P399, MR7, EDENDALE, LONGMARKET, RETIEF, BERG TO EAST STREET CLINIC RANK – EAST OF BOOM (KPC0084).

OUTBOUND: FROM EAST STREET CLINIC BANK- EAST OFF BOOM (KPC0084)

ROUTE: VIA EAST, BOOM, PINE, KEATE, EDENDALE, MR7, P390, P399 TO MAGWAGWA TERMINUS - P390 (KPV0016).

12.4 22068T22068T00053560 - TAFULENI TO PIETERMARITZBURG

INBOUND: FROM TAFULENI TERMINUS - D1128 (KPV0062)

ROUTE VIA D1128, MR7, EDENDALE, LONGMARKET, RETIÉF, BERG, EAST TO EAST STREET CLINIC RANK - EAST OF BOOM (KPC0084).

OUTBOUND:FROM EAST STREET CLINIC RANK- EAST OFF BOOM (KPC0084) ROUTE VIA EAST, BOOM, PINE, KEATE, EDENDALE, MR7, D1128 TO TAFULENI TERMINUS – D1128 (KPV0062)

12.5 22068T22068T00053565 - 10. NCWADI TO PIETERMARITZBURG

INBOUND FROM: NCWADI TO BERG STREET RANK NO.5 - BELOW EAST (KPC0028).

ROUTE: P121, MR7, MOSES MABHIDA (EDENDALE), LANGALIBALELE (LONGMARKET), RETIEF, HOOSEN HAFFEJEE (BERG).

OUTBOUND FROM: BERG STREET RANK NO.5 - BELOW EAST (KPC0028) TO NCWADI.

ROUTE: HOOSEN HAFFEJEE (BERG), MASUKWANA (EAST), PIETERMARITZ, PINE, MOSES MABHIDA (EDENDALE), MR7, P121.

DISPUTES AGAINST MAFUNZE, MPUMUZA, INADI, INCWADI TAXI ASSOCIATION



LGKZNG12-2019-JUN

REGION: ALL

12.6 22068T22068T00053566 - 11, QANDA TO PIETERMARITZBURG

INBOUND FROM: QANDA TERMINUS – D1127 (KPV0065) TO EAST STREET CLINIC RANK – EAST OFF BOOM (KPC0084). ROUTE: D1127, MR7, MOSES MABHIDA (EDENDALE), LANGALIBALELE (LONGMARKET), RETIEF, HOOSEN HAFFEJEE (BERG), MASUKWANA (EAST).

OUTBOUND FROM: EAST STREET CLINIC RANK – EAST OFF BOOM (KPC0084) TO QANDA TERMINUS – D1127 (KPV0065). ROUTE: MASUKWANA (EAST), BOOM, PINE, MOSES MABHIDA (EDENDALE) MR7, D1127.

ALTERNATIVE ROUTINGS

NONE

RESTRICTION

NONE

SPECIAL CONDITIONS NONE

DISPUTES AGAINST MAFUNZE, MPUMUZA, INADI, INCWADI TAXI ASSOCIATION NONE.

12.7 22068T22068T00053555 - 1. MAFUNZE TO PIETERMARITZBURG

INBOUND.
FROM: MAFUNZE ROUTE VIA D1123, D1124, MR 7, EDENDALE, LONGMARKET, RETIEF, BERG TO BERG STREET RANK NO. 5 – BELOW EAST (KPC0028).

FROM BERG STREET RANK NO. 5 - BELOW EAST (KPC0028)"
ROUTE VIA BERG, EAST, PIETERMARITZ, PINE, KEATE, EDENDALE, MR 7, D1124, D1123 TO MAFUNZE – D1123(KPV0036).

12.8 22068T22068T00053556 - 2. GIBSON GATE TO PITERMARITZBURG

INBOUND FROM: GIBSON GATE TERMINUS – SEVONTEIN PRISON (KPV0032). ROUTE: VIA UNNAMED ROAD, D1124, MR7, EDENDALE, LONGMARKET, RETIEF, BERG

TO BERG STREET RANK NO.5 - BELOW EAST (KPC0028).

OUTBOUND FROM: BERG STREET RANK, NO. 5 BELOW EAST (KPC0028). ROUTE VIA BERG, EAST, PIETERMARITZ, PINE, KEATE, EDENDALE, MR 7, D1124, UNNAMED ROAD

TO GIBSON GATE TERMINUS - SEVONTEIN PRISON (KPV0032).

12.9 22068T22068T00053558 - 4. MASWAZINI TO PIETERMARITZBURG

INBOUND FROM: MASWAZINI TERMINUS – D1139 (KPV0084). ROUTE VIA D1139, P402, MR7, EDENDALE, LONGMARKET, RETIEF, BERG TO BERG STREET RANK NO.5 – BELOW EAST (KPC0028).

OUTBOUND FROM: BERG STREET RANK NO.5 BELOW EAST (KPC0028) "ROUTE VIA BERG, EAST, PIETERMARITZ, PINE, KEATE, EDENDALE, MR7, D1139 TO MASWAZINI TERMINUS – D1139 (KPV0084).



LGKZNG12-2019-JUN

REGION: ALL

Application Number: APP0112562 1)

Applicant: TRAVEL FOR CHANGE (PTY) LTD ID NO. 2016/207649/07 Association: NOT AVAILABLE 3)

Existing Licence Holder: NOT APPLICABLE **ID NO.** NOT APPLICABLE 5)

Type of application: NEW OPERATING LICENCE

Vehicle Type: OTHER 9)

Region: DURBAN CENTRAL

Gazette Number: LGKZNG12-2019-JUN 2)

4) **Applicant Address:** C7 RIVERSIDE ESTATE 36 MOUTAINRISE STREET GLENMORE

Existing Licence Holder Address: NOT APPLICABLE 6)

Operating Licence Number: NOTAVAILABLE 8)

1 X 0 (SEATED) 10)

KZPRERC2787671 - CHARTER SERVICE: FROM OCEANIC HOTEL, NORTH BEACH TO PRE-ARRANGED PICK UP POINTS WITHIN KWAZULU NATAL AND SUCH POINTS TO POINTS WITHIN THE REPUBLIC OF SOUTH AFRICA AND RETURN.



LGKZNG12-2019-JUN

REGION: ALL

Application Number: APP0112566 1)

Applicant: ☐ TITO TRANS ID NO. 2005/111820/23 Association: NOT AVAILABLE

Existing Licence Holder: NOT APPLICABLE **ID NO.** NOT APPLICABLE 5)

Type of application: NEW OPERATING LICENCE 7)

9) Vehicle Type: OTHER

3)

12.1

11) Region: UMGUNGUNDLOVU

Gazette Number: LGKZNG12-2019-JUN 2)

4) **Applicant Address:** P.O BOX 23422 VERULAM 4340

Existing Licence Holder Address: NOT APPLICABLE 6)

Operating Licence Number: NOTAVAILABLE 8)

10) 1 X 0 (SEATED)



LGKZNG12-2019-JUN

REGION: ALL

Application Number: APP0112569 1)

Applicant: ☐ TITO TRANS ID NO. 2005/111820/23 Association: NOT AVAILABLE 3)

Existing Licence Holder: NOT APPLICABLE **ID NO.** NOT APPLICABLE 5)

Type of application: NEW OPERATING LICENCE 7)

9) Vehicle Type: OTHER

12.1

11) Region: UMGUNGUNDLOVU

Gazette Number: LGKZNG12-2019-JUN 2)

4) **Applicant Address:** P.O BOX 23422 VERULAM 4340

Existing Licence Holder Address: NOT APPLICABLE 6)

Operating Licence Number: NOTAVAILABLE 8)

10) 1 X 0 (SEATED)



LGKZNG12-2019-JUN

REGION: ALL

Application Number: APP0112570 1)

Applicant: NB MLAMEBE ID NO. 9606205692085

3)

11)

Association: CLERMONT AND KWADABEKA TAXI OWNERS ASS.

Existing Licence Holder: KM MLAMEBE 5)

ID NO. 6709270301088

Gazette Number: LGKZNG12-2019-JUN 2)

4) Applicant Address: 1473 21 AVENUE CLERMONT DURBAN KWA-ZULU NATAL

Existing Licence Holder Address: 112 SHEPSTONE ROAD 6)

NEW GERMANY PINETOWN KWA-ZULU NATAL 3620

Type of application: DECEASED TRANSFER AND NEW OPERATING 7) LÍCENCE

9) Vehicle Type: MINIBUS Region: DURBAN WEST

Operating Licence Number: LKNKZN0119405 8)

10) 1 X 15 (SEATED) + 0 (STANDING)

12.1 2206PC21004R00048109 - KWADABEKA A TO DURBAN

> FROM KWADABEKA A TAXI RANK, PASSING KK HOSTEL TURN LEFT INTO NORTH ROAD, TURN RIGHT INTO 3RD AVENUE JOIN DINKELMAN ROAD, JOINING OTTO VOLEK ROAD, JOIN STAPLETON ROAD, JOIN M13, JOIN N3 TURN RIGHT INTO WESTERN FREEWAY, TURN RIGHT INTO GREY STREET TURN LEFT INTO WEST STREET, TURN LEFT INTO ALIWAL STREET, TURN LEFT INTO PINE STREET, TURN RIGHT INTO RUSSEL STREET, TURN LEFT INTO LEOPOLD STREET, TO CITY MARKET, UNIVERSITY AVENUE TURN RIGHT INTO RANK NO. 231 WARWICK AVENUE AND RETURN WITH WARWICK AVENUE TURN LEFT INTO CANNONGATE ROAD ALONG N3 OFF RAMP AND USING THE SAME ROUTE IN THE OPPOSITE DIRECTION AND PROCEED TO LAWALDRIEF AND TAXI PANK KWA-DABEKA "A" TAXI RANK.

12.2 21004R2206RK00048118 - CLERMONT TO DURBAN

> FROM CLERMONT TAXI RANK TURN RIGHT INTO CLERMONT ROAD, JOIN POSSELT ROAD, TURN LEFT INTO OTTO VOLEK ROAD JOIN STAPLETON. ROAD, TURN RIGHT INTO MIS JOIN NS, WESTERN FREE WAY, TURN RIGHT INTO GREET, TURN LEFT INTO WEST STREET, TURN LEFT INTO ALIWAL STREET, TURN LEFT INTO PINE STREET, TURN LEFT INTO HEST STREET, TURN LEFT INTO LEOPOLD STREET, JOIN MARKET STREET, UNIVERSITY AVENUE TURN RIGHT INTO RANK NO.231 WARWICK AVENUE AND RETURN WITH WARWICK AVENUE, TURN LEFT INTO CANNONGATE ROAD ONTO N3 OFF RAMP AND USE SAME ROUTE TO CLERMONT TAXI RANK.

12.3 21004R2206RK00048119 - CLERMONT TO PINETOWN

> FROM CLERMONT TAXI RANK TURN RIGHT INTO CLERMONT ROAD JOIN POSSELT ROAD JOIN SHEPSTONE ROAD, TURN RIGHT INTO CROMPTON STREET, TURN RIGHT INTO UNION LANE, TURN LEFT INTO GLENUGIE ROAD JOIN MOODIE STREET, TURN RIGHT INTO HILL STREET INTO HILL STREET TAXI RANK

RETURN

FROM HILL STREET TURN LEFT INTO MOODIE STREET JOIN GLENUGIE ROAD, TURN RIGHT INTO LAUTH STREET, TURN LEFT INTO CROMPTON STREET, TURN LEFT INTO SHEPSTONE ROAD JOIN POSSELT ROAD JOIN CLERMONT ROAD TURN RIGHT INTO NORTH ROAD TO CLERMONT TAXI

12.4 21004B2206P900048120 - CLEBMONT TO WESTMEAD

> FROM CLERMONT TAXI RANK TURN INTO CLERMONT ROAD JOIN POSSELT ROAD JOIN SHEPSTONE ROAD, TURN RIGHT INTO CROMPTON STREET TURN RIGHT INTO LAUGHT STREET, TURN LEFT INTO GLENUGIE ROAD, TURN LEFT INTO OLD MAIN ROAD, JOIN RICHMOND ROAD, TURN RIGHT INTO TRAFFORD ROAD JOIN GOODWOOD ROAD, TURN LEFT INTO MAHOGANY ROAD A TO A DESIGNATED TAXI STOP AND RETURN ALONG THE SAME ROUTE TO CLERMONT TAXI RANK.

> FROM CLERMONT TAXI RANK TURN RIGHT INTO CLERMONT ROAD JOIN POSSELT ROAD JOIN SHEPSTONE ROAD, TURN RIGHT INTO CROMPTON STREET, TURN RIGHT INTO LAUTH STREET, TURN LEFT INTO GLENUGIE ROAD, TURN RIGHT INTO OLD MAIN ROAD JOIN RICHMOND ROAD, TURN RIGHT INTO TRAFFORD ROAD JOIN HILLCLIMB ROAD TO MONZA TO A DESIGNATED TAXI STOP AND RETURN TO CLERMONT TAXI RANK ALONG THE

FROM CLERMONT TAXI RANK TURN RIGHT INTO CLERMONT ROAD JOIN POSSELT ROAD SHEPSTONE ROAD, TURN RIGHT INTO CROMPTON STREET, TURN RIGHT INTO LAUTH STREET, TURN LEFT INTO GLENUGIE ROAD TURN RIGHT INTO OLD MAIN ROAD JOIN RICHMOND ROAD, TURN RIGHT INTO ALEXANDER ROAD, TURN LEFT TO MALCOLM ROAD, TURN RIGHT INTO CIRCUIT ROAD, TURN RIGHT INTO CLARK ROAD, TURN LEFT INTO ALEXANDER ROAD TO A DESIGNATED TAXI STOP AND RETURN ALONG THE SAME ROUTE TO CLERMONT TAXI RANK.

21004R2206P900048121 - CONDITIONS GENERAL CONDITIONS APPLICABLE TO ALL ROUTES:

GENERAL CONDITIONS AFFICABLE TO ALL HOUTES.

1). PASSENGERS MAY BE PICKED UP AND/OR SET DOWN ONLY AT DESIGNATED TAXI RANKS OR TAXI STOPS, WHICH SHALL EXCLUDE BUS STOPS.

2) ON THE INBOUND TRIP TO DURBAN, NO PASSENGERS MAY BE PICKED UPEN ROUTE FROM ENTERING THE N3, UNTIL REACHING UNIVERSITY AVENUE TAXI RANK NO.231 3) ON THE TRIP TO MOLWENI WYEBANK, NO PASSENGERS MAY BE SET DOWN UNTIL REACHING M13.

4) ENTRY OR RANKING ON PRIVATE PROPERTY IS NOT PERMITTED WITHOUT THE WRITTEN PERMISSION OF THE LANDLORD, A COPY OF WHICH MUST BE SUPPLIED TO THE BOARD.

S) WITHOUT HAVING ENTERED INTO AN AGREEMENT WITH OTHER OPERATORS ON A COMMON ROUTE, AS CONTEMPLATED BY SECTION 88(2) OF ACT 2000, THE PICKING UP OR SETTING OF PASSENGERS ON SUCH AGREEMENT MUST BE SUPPLIED TO THE BOARD.

6) AT RANKS, WHETHER ON-STREET OR OFF-STREET, ONLY THE TAXIS THAT CAN BE ACCOMADATED IN THE DEMARCATED AREA MAY OCCUPY THE RANK. EXCESS VEHICLES MUST HOLD ELSEWHERE.

RANK. EXCESS VEHICLES MUST HOLD ELSEWHERE.
7) RANK PERMITS OR LETTERS OF AUTHORITY MUST BE PRODUCED IN RESPECT OF ALL RANKS IN MUNICIPAL AREAS, IN PARTICULAR MAJOR
TOWNS AND CITIES AND IN PARTICULAR INTER-PROVINCIAL DESTINATIONS.
8) THE ALLOCATION OF ANY ROUTE OR PORTION OF ROUTE IS SUBJECT TO THE CONDITION THAT IT HAS BEEN APPROVED AND ALLOCATED IN
GOOD FAITH AND THAT SUCH ROUTE WILL BE INVALID SHOULD IT TRANSPIRE THAT THE ROUTE OR PORTION THERE OF WILL, OR HAS CAUSED
CONFLICT DUE TO IT HAVING BEEN APPROVED BASED ON INCORRECT OR FALSE INFORMATION SUPPLIED TO THE BOARD OR AS RESULT OF AN
ERROR.IN SUCH INSTANCE THE OPERATING LICENCE MUST BE RETURNED TO THE BOARD FOR CORRECTION.
9) THE VEHICLE MUST BE COVERED BY MOTOR VEHICLE INSURANCE AS WELL AS PERSONAL LIABILITY INSURANCE.



LGKZNG12-2019-JUN **REGION: ALL**

2206PC2206RK00050236 - KWADABEKA A TO PINETOWN 12.6

FROM KWADABEKA A TAXI RANK, PASSING KK HOSTEL TURN LEFT INTO NORTH ROAD, TURN LEFT INTO 3RD AVENUE JOINING DINKELMAN ROAD, TURN RIGHT INTO SHEPSTONE ROAD, TURN RIGHT INTO CROMPTON STREET, TURN RIGHT INTO UNION LANE, TURN LEFT INTO GLENUGIE ROAD JOINING MOODIE STREET, TURN LEFT INTO HILL STREET, INTO HILL STREET TAXI RANK AND RETURN WITH HILL STREET, TURN LEFT INTO MOODIE STREET JOIN GLENUGIE ROAD TURN RIGHT INTO LAUTH STREET, TURN LEFT INTO CROMPTON STREET, TURN LEFT INTO SHEPSTONE ROAD TURN RIGHT INTO DINKELMAN ROAD TURN LEFT INTO NORTH ROAD, AND PROCEED TO KWA-DABEKA A TAXI RANK.

12.7 2206PC2206RK00050238 - KWADABEKA D TO PINETOWN

FROM KWA DABEKA, D TAXI RANK, PASSING KWA- DABEKA CLINIC TURN RIGHT INTO NORTH ROAD, TURN RIGHT INTO 3RD AVENUE JOIN DINKELMAN ROAD, TURN RIGHT INTO SHEPSTONE ROAD, TURN RIGHT INTO CROMPTON STREET, TURN RIGHT INTO UNION LANE, TURN LEFT INTO GLENUGIE ROAD JOIN MOODIE STREET, TURN RIGHT INTO HILL STREET, INTO HILL TAXI RANK AND RETURN WITH HILL STREET, TURN LEFT INTO MOODIE STREET JOIN GLENUGIE ROAD, TURN RIGHT INTO LAUTH STREET, TURN LEFT INTO CROMPTON STREET, TURN LEFT INTO SHEPSTONE ROAD, TURN RIGHT INTO DINKELMAN ROAD, TURN LEFT INTO 1ST AVENUE, LEFT INTO NORTH ROAD AND PROCEED TO KWA DABEKA "D" TAXI RANK.

12.8 2206PC2206LS00050241 - KWADABEKA D TO DURBAN

FROM KWADABEKA D TAXI RANK, PASSING KWADABEKA CLINIC TURN RIGHT INTO NORTH ROAD, TURN RIGHT INTO 3RD AVENUE, JOIN DINKLEMAN ROAD, JOIN OTTO VOLEK ROAD, JOIN STAPLETON ROAD, TURN LEFT TO M13, JOIN N3, WESTERN FREE WAY, TURN RIGHT INTO GREY STREET, TURN LEFT INTO WEST STREET, TURN LEFT INTO HILEFT INTO PINE STREET, TURN RIGHT INTO RUSSEL STREET, TURN LEFT INTO LEOPOLD STREET, TURN RIGHT INTO CITY MARKET, UNIVERSITY AVENUE, TURN RIGHT INTO RANK NO. 231 WARWICK AVENUE AND RETURN WITH WARWICK AVENUE, TURN RIGHT INTO CANNONGATE ROAD ALONG N3 OFF RAMP AND USING THE SAME ROUTE IN THE OPPOSITE DIRECTION AND PROCEED TO KWADABEKA D TAXI RANK.

12.9 2206PC2206LS00050243 - KK HOSTEL TO DURBAN

FROM KK TAXI RANK TURN LEFT INTO NORTH ROAD, TURN RIGHT INTO 12TH STREET JOIN DINKELMAN ROAD JOIN OTTO VOLEK ROAD, JOIN STAPLETON ROAD, TURN RIGHT INTO M13 JOIN N3, TURN RIGHT INTO WESTERN FREEWAY, TURN RIGHT INTO GREY STREET, TURN LEFT INTO WEST STREET, TURN LEFT INTO HIGHT INTO GREY STREET, TURN LEFT INTO LEOPOLD STREET, TURN RIGHT INTO RUSSEL STREET, TURN LEFT INTO LEOPOLD STREET, TO CITY MARKET, UNIVERSITY AVENUE, TURN RIGHT INTO RANK NO. 231/ WARWICK AVENUE AND RETURN WITH WARWICK AVENUE TURNING LEFT INTO CANNONGATE ROAD ALONG N3 OFF RAMP AND USING THE SAME ROUTE PROCEEDING TO KK HOSTEL TAXI RANK.

12.10 2206PC2206RK00050246 - KK HOSTEL TO PINETOWN

FROM KK RANK TURN LEFT INTO NORTH ROAD, TURN RIGHT INTO 12TH STREET, JOIN DINKELMAN ROAD, TURN RIGHT INTO SHEPSTONE ROAD, TURN RIGHT INTO CROMPTON STREET, TURN RIGHT INTO UNION LANE, TURN LEFT INTO GLENUGIE ROAD, JOIN MOODIE STREET, TURN LEFT INTO HILL STREET INTO HILL STREET INTO MOODIE STREET, JOIN GLENUGIE ROAD, TURN RIGHT INTO LAUTH STREET, TURN LEFT INTO CROMPTON STREET, TURN LEFT INTO SHEPSTONE ROAD, TURN RIGHT INTO DINKELMAN ROAD, TURN RIGHT INTO IST AVENUE, TURN LEFT INTO NORTH ROAD, TURN RIGHT INTO AND INTO KK TAXI RANK.

12.11 2206PC2206RK00050247 - KK HOSTEL TO WESTMEAD

FROM KK TAXI RANK TURN LEFT INTO NORTH ROAD, TURN RIGHT INTO 12TH STREET, JOIN DINKELMAN ROAD, TURN RIGHT INTO SHEPSTONE ROAD, TURN LEFT INTO CROMPTON STREET, TURN RIGHT INTO LAUTH STREET, TURN LEFT INTO GLENUGIE ROAD, TURN RIGHT INTO OLD MAIN ROAD, RICHMOND ROAD, TURN RIGHT INTO TRAFFORD STREET, JOIN GOODWOOD ROAD, TURN LEFT INTO MAHOGANY ROAD TO A DESIGNATED TAXI STOP AND RETURN ALONG THE SAME ROUTE TO KK TAXI RANK.

FROM KK TAXI RANK TURN LEFT INTO NORTH ROAD, TURN RIGHT INTO 12TH STREET JOIN DINKELMAN ROAD, TURN RIGHT INTO SHEPSTONE ROAD, TURN RIGHT INTO CROMPTON STREET, TURN RIGHT INTO LAUGHT STREET, TURN LEFT INTO GLENUGIE ROAD, TURN RIGHT INTO OLD MAIN ROAD, RICHMOND ROAD, TURN RIGHT INTO TRAFFORD STREET JOIN HILLCLIMB ROAD, TO MONZA ROAD TO A DESIGNATED TAXI STOP, AND RETURN ALONG THE SAME ROUTE TO KK TAXI RANK

FROM KK TAXI RANK TURN LEFT INTO NORTH ROAD, TURN RIGHT INTO 3RD AVENUE JOIN DINKELMAN
ROAD, TURN RIGHT INTO SHEPSTONE ROAD, TURN RIGHT INTO CROMPTON STREET, TURN RIGHT INTO LAUGHT ROAD, TURN LEFT INTO GLENUGIE
ROAD, TURN RIGHT INTO OLD MAIN ROAD, RICHMOND ROAD, TURN RIGHT INTO ALEXANDER ROAD, TURN LEFT INTO MALCOM ROAD, TURN RIGHT
INTO CIRCUIT ROAD, TURN RIGHT INTO CLARK ROAD, TURN LEFT UNTO ALEXANDER ROAD TO A DESIGNATED TAXI STOP, AND RETURN ALONG THE SAME ROUTE TO KK TAXI RANK



LGKZNG12-2019-JUN

REGION: ALL

Application Number: APP0112571 1)

Applicant: ☐ TITO TRANS ID NO. 2005/111820/23 Association: NOT AVAILABLE 3)

Existing Licence Holder: NOT APPLICABLE **ID NO.** NOT APPLICABLE 5)

Type of application: NEW OPERATING LICENCE 7)

9) Vehicle Type: OTHER

12.1

11) Region: UMGUNGUNDLOVU

Gazette Number: LGKZNG12-2019-JUN 2)

4) **Applicant Address:** P.O BOX 23422 VERULAM 4340

Existing Licence Holder Address: NOT APPLICABLE 6)

Operating Licence Number: NOTAVAILABLE 8)

10) 1 X 0 (SEATED)

3)

12.1



GAZETTE

LGKZNG12-2019-JUN

REGION: ALL

Application Number: APP0112573 1)

Applicant: ☐ TITO TRANS ID NO. 2005/111820/23 Association: NOT AVAILABLE

Existing Licence Holder: NOT APPLICABLE **ID NO.** NOT APPLICABLE 5)

Type of application: NEW OPERATING LICENCE 7)

9) Vehicle Type: OTHER

11) Region: UMGUNGUNDLOVU

Gazette Number: LGKZNG12-2019-JUN 2)

4) **Applicant Address:** P.O BOX23422 VERULAM 4340

Existing Licence Holder Address: NOT APPLICABLE 6)

Operating Licence Number: NOTAVAILABLE 8)

10) 1 X 0 (SEATED)



LGKZNG12-2019-JUN

REGION: ALL

Application Number: APP0112576 1)

Applicant: ☐ TITO TRANS ID NO. 2005/111820/23 Association: NOT AVAILABLE 3)

Existing Licence Holder: NOT APPLICABLE **ID NO.** NOT APPLICABLE 5)

Type of application: NEW OPERATING LICENCE 7)

9) Vehicle Type: OTHER

12.1

11) Region: UMGUNGUNDLOVU

Gazette Number: LGKZNG12-2019-JUN 2)

4) **Applicant Address:** P.O BOX 23422 VERULAM 4340

Existing Licence Holder Address: NOT APPLICABLE 6)

Operating Licence Number: NOTAVAILABLE 8)

10) 1 X 0 (SEATED)

2)

4)

6)

3)

12.1



GAZETTE

LGKZNG12-2019-JUN

REGION: ALL

Application Number: APP0112578 1)

Applicant: ☐ TITO TRANS ID NO. 2005/111820/23 Association: NOT AVAILABLE

Existing Licence Holder: NOT APPLICABLE **ID NO.** NOT APPLICABLE 5)

11) Region: UMGUNGUNDLOVU

Type of application: NEW OPERATING LICENCE 7) 9) Vehicle Type: OTHER

Existing Licence Holder Address: NOT APPLICABLE

Operating Licence Number: NOTAVAILABLE 8)

Gazette Number: LGKZNG12-2019-JUN

Applicant Address: P.O BOX 23422 VERULAM

10) 1 X 0 (SEATED)

4340



LGKZNG12-2019-JUN

REGION: ALL

Application Number: APP0112584 1)

Applicant: ☐ TITO TRANS ID NO. 2005/111820/23 Association: NOT AVAILABLE 3)

Existing Licence Holder: NOT APPLICABLE **ID NO.** NOT APPLICABLE 5)

Type of application: NEW OPERATING LICENCE 7)

9) Vehicle Type: OTHER

12.1

11) Region: UMGUNGUNDLOVU

Gazette Number: LGKZNG12-2019-JUN 2)

4) **Applicant Address:** P.O BOX 23422 VERULAM 4340

Existing Licence Holder Address: NOT APPLICABLE 6)

Operating Licence Number: NOTAVAILABLE 8)

10) 1 X 0 (SEATED)

3)

12.1



GAZETTE

LGKZNG12-2019-JUN

REGION: ALL

Application Number: APP0112588 1)

Applicant: ☐ TITO TRANS ID NO. 2005/111820/23 Association: NOT AVAILABLE

Existing Licence Holder: NOT APPLICABLE **ID NO.** NOT APPLICABLE 5)

Type of application: NEW OPERATING LICENCE 7)

9) Vehicle Type: OTHER

11) Region: UMGUNGUNDLOVU

Gazette Number: LGKZNG12-2019-JUN 2)

4) **Applicant Address:** P.O BOX 23422 VERULAM 4340

Existing Licence Holder Address: NOT APPLICABLE 6)

Operating Licence Number: NOTAVAILABLE 8)

10) 1 X 0 (SEATED)



LGKZNG12-2019-JUN

REGION: ALL

Application Number: APP0112592 1)

Applicant: ☐ TITO TRANS ID NO. 2005/111820/23 Association: NOT AVAILABLE 3)

Existing Licence Holder: NOT APPLICABLE **ID NO.** NOT APPLICABLE 5)

Type of application: NEW OPERATING LICENCE 7)

9) Vehicle Type: OTHER

12.1

11) Region: UMGUNGUNDLOVU

Gazette Number: LGKZNG12-2019-JUN 2)

4) **Applicant Address:** P.O BOX 23422 VERULAM 4340

Existing Licence Holder Address: NOT APPLICABLE 6)

Operating Licence Number: NOTAVAILABLE 8)

10) 1 X 0 (SEATED)

3)

12.1



GAZETTE

LGKZNG12-2019-JUN

REGION: ALL

Application Number: APP0112596 1)

Applicant: ☐ TITO TRANS ID NO. 2005/111820/23 Association: NOT AVAILABLE

Existing Licence Holder: NOT APPLICABLE **ID NO.** NOT APPLICABLE 5)

Type of application: NEW OPERATING LICENCE 7)

9) Vehicle Type: OTHER

11) Region: UMGUNGUNDLOVU

Gazette Number: LGKZNG12-2019-JUN 2)

4) **Applicant Address:** P.O BOX 23422 VERULAM 4340

Existing Licence Holder Address: NOT APPLICABLE 6)

Operating Licence Number: NOTAVAILABLE 8)

10) 1 X 0 (SEATED)

2)



GAZETTE

LGKZNG12-2019-JUN

REGION: ALL

Application Number: APP0112597 1)

Applicant: ☐ TITO TRANS ID NO. 2005/111820/23 Association: NOT AVAILABLE 3)

Existing Licence Holder: NOT APPLICABLE **ID NO.** NOT APPLICABLE 5)

Type of application: NEW OPERATING LICENCE 7)

9) Vehicle Type: OTHER

12.1

Region: UMGUNGUNDLOVU 11)

4) **Applicant Address:**

P.O BOX 23422 VERULAM 4340

Existing Licence Holder Address: NOT APPLICABLE 6)

Operating Licence Number: NOTAVAILABLE 8)

Gazette Number: LGKZNG12-2019-JUN

10) 1 X 0 (SEATED)



LGKZNG12-2019-JUN

REGION: ALL

Application Number: APP0112599 1)

3) Applicant: VS GCUME

ID NO. 5407280477086 Association: UNDERBERG TAXI ASSOCIATION

Type of application: NEW OPERATING LICENCE

Gazette Number: LGKZNG12-2019-JUN 2)

4) **Applicant Address:** P.O. BOX 226 HIMEVILLE KWA ZULU NATAL

Existing Licence Holder Address: NOT APPLICABLE 6)

Existing Licence Holder: NOT APPLICABLE **ID NO.** NOT APPLICABLE

Operating Licence Number: LGKZN0503000066 8)

1 X 15 (SEATED) + 0 (STANDING) 10)

Vehicle Type: MINIBUS 9)

Region: SISONKE 11)

5)

7)

12.1 22068T22068T00050640 - 1. HIMEVILLE & UNDERBERG -PIETERMARITZBURG.

INBOUND FROM: HIMEVILLE & UNDERBERG TO CHURCH STREET RANK NO.1 CHURCH/PINE (KPC0031).

ROUTE: VIA P126, MR7, EDENDALE, LONGMARKET, RITIEF, BOOM, PINE.
FROM UNDERBERG TAXI RANK TURN LEFT ONTO R617 PICK UP, AT FARM UNTIL PEVENSEY TURN OFF (SECOND TURN OFF) & OFFLOAD IN BULWER, KUMBA, NCWADI, BOSTON, ELANDSKOP, TAYLORS HALT, EDENDALE & P.M.BURG.

OUTBOUND FROM:CHURCH STREET RANK NO.1-CHURCH/PINE (KPC0031) TO HIMEVILLE & UNDERBERG.

ROUTE: VIA CHURCH KEATE, EDENDALE, MR7 AND P126.
LOAD IN P.M.B TAXI RANK TURN LEFT ON TO KEATE, EDENDALE, MR7 & TURN ONTO P126 & PACK UP IN BOSTON, ELANSKOP, TAYLORS HART, TURN OFF, NKUMBA, BULWER, CENTECOW TURN-OFF FARMS TO UNDERBERG.



LGKZNG12-2019-JUN

REGION: ALL

1)	Application Number: APP0112601	2)	Gazette Number: LGKZNG12-2019-JUN
3)	Applicant: FR MAZIBUKO ID NO. 6203025276084 Association: NQUTHU DISTRICT PIONEERS TAXI ASSOC.	4)	Applicant Address: PO BOX 436 NQUTHU
5)	Existing Licence Holder: NOT APPLICABLE ID NO. NOT APPLICABLE	6)	3135 Existing Licence Holder Address: NOT APPLICABLE
7)	Type of application: INCREASE IN CARRYING CAPACITY AND COV	8)	Operating Licence Number: LGKZN0203000593
9)	Vehicle Type: MIDIBUS	10)	1 X 22 (SEATED) + 0 (STANDING)
11)	Region: UMZINYATHI		
12.1	2207GY2207GY00050412 - GRACE SUB TO NZIMANDE FROM GRACE SUB RANK, INTO AND ALONG P54, INTO R34, RIGHT INTO P25	1 AND P	ROCEED TO NZIMANDE MINE AND RETURN.
12.2	2207GY2207GY00050413 - GRACE SUB TO NZIMANDE FROM GRACE SUB RANK, INTO AND ALONG P54, INTO R34, RIGHT INTO P25	1 AND P	ROCEED TO NZIMANDE MINE AND RETURN.
12.3	2207GY2207GY00047657 - NQUTU TO EMPANGENI FROM NQUTHU TAXI RANK ALONG THE SAME ROUTE AS IN 3ABOVE,UP TO R34,WHICH BECOMES MAIN ROAD AND PROCEED DIRECT TO EMPANGENI T		
12.4	2207GY2207GY00047664 - NQUTU TO QHUDENI FROM NQUTHU TAXI RANK INTO AND ALONG R68 AND AND TURN RIGHT IN ALONG THE FOWARD ROUTE IN REVERSE.	TO P16/	3 TO P32 KWABALOYI QHUDENI AND RETURN TO NQUTHU WITH
12.5	2207GY2207GY00047665 - SIBONGILE TO NQUTU FROM SIBONGILE ALONG L1993 INTO R68 AND PROCEED INTO NQUTHU TAX	XI RANK	AND RETURN.
12.6	2207GY2207GY00047666 - MABULULWANE TO NQUTU FROM MABULULWANE SUB TAXI RANK INTO AND ALONG D1297 INTO R68 AF	ND PRO	CEED TO NQUTHU TAXI RANK AND RETURN.
12.7	2207GY2207GY00047672 - ZICOLE TO NQUTU FROM KWAMBATHA TRADING STORE INTO AND ALONG D1347,RIGHT INTO F FORWARD ROUTE IN REVERSE.	P54 AND	PROCEED TO NQUTHU TAXI RANK AND RETURN ALONG THE
12.8	2207GY2207GY00047673 - ST. AUGUSTINE TO NQUTU FROM AUGUSTINE'S SCHOOL INTO AND ALONG D1361,RIGHT INTO R68 AND ROUTE IN RESERVE.) PROCE	EED TO NQUTHU TAXI RANK AND RETURN ALONG THE FORWARD
12.9	2207GY2207GY00047674 - SILUTSHANA TO NQUTU FROM SILUTSHANA SUB RANK INTO AND ALONG R68 TO NQUTHU TAXI RAN	IK AND F	RETURN ALONG THE FORWARD ROUTE IN RESERVE
12.10	2207GY2207GY00047675 - HLATHI DAM TO NQUTU FROM HLATHI DAM SUB RANK INTO AND ALONG R68 TO NQUTHU TAXI RANI	K AND F	ETURN ALONG THE FORWARD ROUTE IN RESERVE.
12.11	2207GY2207GY00047676 - ISANDLWANA TO NQUTHU FROM ISANDLWANA SUB RANK INTO AND ALONG P58,TURN LEFT INTO R68 FORWARD ROUTE IN REVERSE.	AND PR	OCEED TO NQUTHU TAXI RANK AND RETURN ALONG THE
12.12	2207GY2207GY00047678 - NCEPHENI TO NQUTU FROM NCEPHENI SUB TAXI RANK INTO AND ALONG P58,TURN INTO R68 ANI ROUTE IN RESERVE.	D PROC	EED TO NQUTHU TAXI RANK AND RETURN ALONG THE FORWARD
12.13	2207GY2207GY00050375 - MABULULWANE TO NQUTU FROM MABULULWANE SUB TAXI RANK INTO AND ALONG D1297 INTO R68 AN	ND PRO	CEED TO NQUTHU TAXI RANK AND RETURN.
12.14	2207GY2207GY00050409 - HLAZAKAZI TO NQUTHO FROM HLAZAKAZI SUB TAXI RANK INTO AND ALONG D1362, INTO R68 AND P	ROCEE	D TO NQUTHU TAXI RANK AND RETURN.
12.15	2207GY2207GY00050410 - MBOKODWENI TO NQUTU FROM MBOKODWE TO NQUTHU INTO AND ALONG L1992, INTO R68 PROCEE	D TO NO	QUTHU TAXI RANK AND RETURN.
12.16	2207GY2207GY00050411 - GRACE SUB TO NQUTU FROM GRACE SUB RANK INTO AND ALONG P53 TO NQUTHU TAXI RANK AND	RETU	RN.
12.17	2207GY2207GY00050414 - GRACE SUB TO MONDLO FROM GRACE SUB RANK TO MONDLO ALONG P411 AND RETURN.		
12.18	2207GY2207GY00050417 - GRACE SUB TO KINGSLEY FROM GRACE SUB RANK TO KINGSLEY, INTO AND ALONG P54 TO BLOODRI' APPROVED TAXI RANK AND RETURN.	VER, LE	FT INTO P34-2, INTO P33, LEFT INTO KINGSLEY, INTO AN
12.19	2207GY2207GY00050418 - GRACE SUB TO UTRECHT FROM GRACE SUB TAXI RANK, INTO AND ALONG P54, INTO R34 (P41), AND F	PROCEE	ED TO UTRECHT, LEFT INTO UTRECHT TAXI RANK AND RETURN.



LGKZNG12-2019-JUN

REGION: ALL

1) Application Number: APP0112607

3) Applicant: PI NDLANGISA ID NO. 5801270684083

Association: HIGHFLATS TAXI ASSOCIATION

5) Existing Licence Holder: NOT APPLICABLE

ID NO. NOT APPLICABLE

7) Type of application: NEW OPERATING LICENCE

9) Vehicle Type: MINIBUS

11) Region: SISONKE

2) Gazette Number: LGKZNG12-2019-JUN

4) Applicant Address: P.O. BOX 378 HIGHFLATS 3306

6) Existing Licence Holder Address:

NOT APPLICABLE

8) Operating Licence Number: NOTAVAILABLE

10) 1 X 15 (SEATED) + 0 (STANDING)

12.1 2100HE21004R10048948 - HIGHFLATS TO DURBAN

FROM HIGHFLATS TAXI RANK, TURN LEFT INTO R612 AND PROCEED TO PARK RYNIE, LEFT INTO N2 AND PROCEED TO DURBAN, ENTERING DURBAN ALONG THE (M4) SOUTHERN FREEWAY, TURN LEFT INTO MOORE ROAD AND PROCEED TO RANK 100A IN SYDNEY ROAD AND RETURN TO HIGHFLATS TAXI RANK 4S FOLLOWS:

FROM SYDNEY ROAD TAXI RANK, RIGHT INTO CANBERRA ROAD OR MC DONALD ROAD, RIGHT INTO GALE STREET AND PROCEED AS PER ROUTE 1 IN THE OPPOSITE DIRECTION TO HIGHFLATS TAXI RANK.

NBOUND ROUTE

SAME AS ROUTE 1 UP TO M4 THEN: LEFT INTO SMITH STREET OR LEFT INTO MOORE ROAD, RIGHT INTO WARWICK AVENUE, LEFT INTO ETNA LANE AND PROCEED TO ETNA ROAD TAXI RANK, AND RETURN SUBSTANTIALLY ALONG THE SAME ROUTES TO HIGHFLATS.

12.2 2100HE2100H310048949 - HIGHFLATS TO PIETERMARITZBURG

FROM HIGH FLATS TAXI RANK, RIGHT INTO AND ALONG R612, TURN RIGHT INTO R56 AND PROCEED TO PORT SHEPSTONE ROAD TAXI RANK IN RICHMOND AND RETURN TO R56 AND PROCEED TO PIETERMARITZBURG, ENTERING PIETERMARITZBURG ALONG RICHMOND ROAD, ALEXANDRA ROAD, LEFT INTO COMMERCIAL ROAD, RIGHT INTO LONGMARKET STREET, LEFT INTO OLD MARKET TAXI RANK AND RETURN ALONG LONGMARKET STREET, RIGHT INTO BOSCHOFF STREET, RIGHT INTO LOOP STREET, LEFT INTO COMMERCIAL ROAD AND RETURN TO HIGHFLATS ALONG THE SAME ROUTE IN THE OPPOSITE DIRECTION.

12.3 2100HE22066O10048951 - HIGHFLATS TO UMZINTO

FROM HIGHFLATS TAXI RANK, TURNS LEFT INTO R612 AND PROCEED TO UMZINTO TAXI RANK AND RETURN ALONG THE SAME ROUTE.

12.4 2100HE22066O10048952 - HIGHFLATS TO HLOKOZI FROM HIGHFLATS TAXI RANK INTO R612, TURN INTO AND ALONG P73 TO HLOKOZI TAXI RANK AND RETURN ALONG THE SAME ROUTE.

12.5 2100HE22066V10048953 - HIGHFLATS TO ST FAITHS

FROM HIGHFLATS TAXI RANK TO ST FAITHS TAXI RANK ALONG P68 AND RETURN.

12.6 2100HE22069U10048950 - HIGHFLATS TO IXOPO FROM HIGHFLATS TAXI RANK INTO ALONG R612 TO IXOPO, LEFT INTO MAIN STREET TO THE IXOPO TAXI RANK IN MAIN STREET AND RETURN TO HIGHFLATS TAXI RANK ALONG THE SAME ROUTE.

12.7 K2NPR32000882OL98185 - HIGHFLATS TO DURBAN.

FROM HIGHFLATS TAXI RANK TURN LEFT INTO D47 RIGHT INTO R612, RIGHT INTO P113, TURN RIGHT INTO R56, TURN RIGHT INTO UMLAAS ROAD (R603) PROCEED UNTIL YOU JOIN N3 TO DURBAN, PROCEED ON THE N3, TURN LEFT INTO M13,TURN LEFT TO JOIN JOSIAH GUMEDE ROAD TO PINETOWN, DROP PASSENGERS ONLY ON JOSIAH GUMEDE ROAD (OPPOSITE KFC), CONTINUE ON JOSIAH GUMEDE TURN RIGHT INTO CROMPTON ROAD, TURN LEFT INTO M13, JOIN THE N3 TO DURBAN, SLIDE LEFT INTO N OLD DUTCH ROAD, TURN RIGHT INTO MARKET ROAD, RIGHT INTO CHRIS NTULI ROAD, (AROUND THE VICTORIA BUS TERMINUS), TURN RIGHT INTO WARWICK AVENUE/ JULIUS NYERERE, LEFT INTO ETNA LANE TAXI RANK AND RETURN ALONG THE SAME ROUTE TO HIGHFLATS.

12.8 K2NPR32000882OL98193 - HIGHFLATS TO DURBAN VIA SPRINGVALE.

FROM HIGHFLATS TAXI RANK TURN LEFT INTO D47 RIGHT INTO R612, TURN RIGHT INTO P113, PICK UP PASSENGERS, TURN RIGHT INTO P77 PICK UP PASSENGER, TURN RIGHT ON P729 PICK UP PASSENGERS UNTIL YOU REACH THE JUNCTION OF D1005 AND P729 RETURN ALONG P729 AND THEN TURN RIGHT INTO P77 PICK UP PASSENGERS UNTIL JUNCTION OF P77 AND D965 AND RETURN ALONG P77, TURN RIGHT ON D968 UNTIL THE DEAD END AND RETURN ALONG D968 PICK UP PASSENGERS TURN RIGHT INTO D340 THEN TURN LEFT ON D967 PICK UP PASSENGERS UNTIL JUNCTION OF D967 AND D968. RETURN ALONG D967 PROCEED UNTIL TURN LEFT INTO D340, PICK UP PASSENGERS, TURN RIGHT INTO D137 PROCEED UNTIL THE ROADS ENDS AND RETURN ALONG THE SAME ROAD D1037 PICKING UP PASSENGERS, TURN RIGHT INTO D340 PICK UP PASSENGERS, TURN RIGHT INTO P139 PICK UP PASSENGERS, TURN RIGHT INTO P139 PICK UP PASSENGERS, TURN RIGHT INTO R566, TURN RIGHT INTO D340 PICK UP PASSENGERS, TURN RIGHT INTO P139 PICK UP PASSENGERS, TURN RIGHT INTO D340 PICK UP PASSENGERS, TURN RIGHT INTO P139 PICK UP PASSENGERS, TURN RIG



LGKZNG12-2019-JUN

REGION: ALL

Application Number: APP0112615 1)

Applicant: TD NKALA 3) ID NO. 6512075489086

Association: MUSGRAVE TAXI ASSOCIATION (M&M)

Gazette Number: LGKZNG12-2019-JUN 2)

Applicant Address 1032 WESTRICH RD NEWLANDS WEST, DURBAN KWAZULU-NATAL

4)

Existing Licence Holder: NOT APPLICABLE 5) ID NO. NOT APPLICABLE

Existing Licence Holder Address: 6) NOT APPLICABLE

Type of application: NEW OPERATING LICENCE 7)

Vehicle Type: MINIBUS TAXI 9) Region: DURBAN CENTRAL 11)

Operating Licence Number: LGKZN1303000099 8)

10) 1 X 9-16 (SEATED) + 0 (STANDING)

21004R2206LT00049196 - FROM APPROVED TAXI RANK IN PINE STREET (RANK 115) TURN LEFT INTO GARDNER STREET, TURN INTO SMITH STREET, PICK UP AND DROP OFF ALONG SMITH STREET, THEN TURN RIGHT INTO FIELD STREET, PICK UP ALL COMMUTERS INTENDED TO BE CONVEYED TO KWAMASHU TAXI RANK, TEACHERS CENTRE, DURBAN RAILWAY STATION, GAME CITY AND ALL THE WAY TO MORNINGSIDE AND BEREA AREAS. THEN PROCEED INTO ALBERT STREET PROCEED INTO (R102) UMNGENI ROAD, PICK UP AND DROP OFF AT DURBAN RAILWAY STATION, PICK UP AND DROP OFF, THEN TURN LEFT INTO KENT ROAD, PICK UP DROP AT GAME CITY PROCEED INTO FIRST AVENUE, THEN MITCHELL CIRCLE, PROCEED INTO FLORIDA ROAD. PICK UP AND DROP OFF EN-ROUTE, THEN TURN LEFT INTO MUSGRAVE CENTRE, PROCEED AND TURN LEFT INTO (M13) BEREA 12.1 ROAD NORTH PICK UP AND DROP OFF. THEN PROCEED AT BEREA CENTRE AND ALONG BEREA ROAD. PROCEED INTO WEST STREET ONLY DROPPING OFF, TURN LEFT INTO ALIWAL STREET THEN LEFT INTO PINE STREET TAXI RANK 115.

12.2 220B8Q2206LT00179197 - INTER - CITY TO MITCHELL PARK (MORNING & BEREA)

FROM APPROVED TAXI RANK IN PINE STREET TURN LEFT INTO GARDINER STREET THEN TURN RIGHT INTO SMITH STREET THEN RIGHT INTO FIELD STREET, PICK-UP ALL COMMUTERS INTENDED TO BE CONVEY TO KWAMASHU RANK, TEACHERS CENTRE, DURBAN RAILWAY STATION, GAME CITY

AND ALL THE WAY TO MORNINGSIDE AND BEREA AREAS THEN PROCEED INTO ALBERT STREET AND PROCEED INTO (R102) UMGENI ROAD PICK-UP AND DROP- OFF AT DURBAN RAILWAY STATION PICK-UP AND DROP-OFF THEN TURN LEFT INTO KENT ROAD PICK-UP AND DROP-OFF AT THE GAME CITY PROCEED INTO 1ST AVE THEN MITCHELL CIRCLE PROCEED INTO FLORIDA PICK-UP AND DROP-OFF EN ROUTE THEN THEN LEFT INTO MUSGRAVE ROAD PICK-UP AND DROP-OFF ALONG THE ROUTE AND AT MUSGRAVE CENTRE THEN PROCEED AND TURN LEFT INTO (M13)BEREA ROAD NORTH PICK-UP AND DROP-OFF THEN TURN RIGHT INTO BOTANIC GARDENS AND ALONG BEREA ROAD THEN PROCEED INTO WEST STREET AND DROPPING-OFF ONLY TILL TURN LEFT INTO ALIWAL STREET THEN LEFT INTO PINE STREET WHEN PROCEED INTO STREET THEN LEFT INTO PINE STREET WHEN PROCEED INTO STREET AND DROPPING-OFF ONLY TILL TURN LEFT INTO ALIWAL STREET THEN LEFT INTO PINE STREET WHERE THE STARTING POINT IS SITUATED, RANK 115.

21004R2206R200049340 - 1 CITY TO TOLLGATE (GLENWOOD & BEREA)
FROM TAXI RANK 115 IN PINE STREET, TURN LEFT INTO GARDINER STREET, THEN TURN RIGHT INTO SMITH STREET TO PICK UP, THEN LEFT TO
SYDNEY ROAD, PICK UP AND DROP OFF, THEN RIGHT INTO (M11) MOORE ROAD, PICK UP AND DROP OFF, THEN TURN RIGHT INTO BRAND ROAD, PICK
UP AND DROP OFF AT DAVENPORT CENTRE, THEN PROCEED AND TURN RIGHT INTO MCDONALD ROAD, THEN TURN RIGHT INTO CHELMSFORD
ROAD, PICK UP AND DROP OFF, THEN TURN LEFT INTO CLARK ROAD, PICK UP AND DROP OFF, THEN TURN RIGHT INTO SOUTH RIDGE ROAD (ENTRY
OR RANKING ON PRIVATE PROPERTY IS NOT PERMITTED WITHOUT THE WRITTEN PERMISSION OF THE LANDLORD, A COPY OF WHICH MUST BE
SUPPLIED TO BOARD), TURN RIGHT INTO ENTABENI HOSPITAL TO PICK UP AND DROP OFF FROM ENTABENI HOSPITAL (ENTRY OR RANKING ON
PRIVATE PROPERTY IS NOT PERMITTED WITHOUT THE WRITTEN PERMISSION OF THE LANDLORD, A COPY OF WHICH MUST BE SUPPLIED TO THE
BOARD), TURN LEFT INTO SOUTH RIDGE ROAD, RIGHT INTO CLARK ROAD, LEFT INTO CHELMSFORD ROAD, RIGHT INTO MOORE ROAD, LEFT INTO
UMBILO ROAD, RIGHT INTO SEREA ROAD, PROCEED TO AND ALONG WEST STREET, OFF-LOADING ONLY, TURN LEFT INTO ALIWAL STREET, LEFT
INTO PINE STREET INTO TAXI RANK 115.4.1.1. ALTERNATIVE RETURN ROUTEFROM ENTABENI HOSPITAL PICK UP AND TURN LEFT INTO SOUTH
RIDGE ROAD, TURN RIGHT INTO CLARK ROAD, TURN RIGHT INTO CHELMSFORD ROAD, TO PICK UP AND TURN LEFT INTO AVENPORT CENTRE,
TURN RIGHT INTO MOORE ROAD, PICK UP AND DROP OFF, TURN LEFT INTO BRAND ROAD TO PICK UP AND DROP OFF AT DAVENPORT CENTRE,
TURN RIGHT INTO MOORE ROAD, PICK UP AND DROP OFF, LEFT INTO UMBILO ROAD, RIGHT INTO BEREA ROAD, PROCEED TO WEST STREET, OFFLOADING ONLY, TURN LEFT INTO ALIWAL STREET, LEFT INTO STREET TO TAXI RANK 115."4.2CITY TO TOLLGATE (GLENWOOD & BEREA):
"ALTERNATIVEFROM APPROVED TAXI RANK 115 IN PINE STREET FOR TAXI RANK 115."4.2CITY TO TOLLGATE (GLENWOOD & BEREA):
"ALTERNATIVEFROM APPROVED TAXI RANK 115 IN PINE STREET PROCEED TILL MOORE ROAD, PICK UP AND DROP OFF AT ST
AUGUSTINE HOSPITAL, THEN TURN RIGHT INTO CLARK 12.3 21004R2206R200049340 - 1 CITY TO TOLLGATE (GLENWOOD & BEREA)

12.4 220B8Q2206LT00179196 - INTER-CITY TO MUSGRAVE (BEREA & MORNINGSIDE):

22088Q2206LT00179196 - INTER-CITY TO MUSGRAVE (BEREA & MORNINGSIDE):
FROM APPROVED TAXI RANK IN PINE STREET TURN LEFT INTO GARDINER STREET TURN RIGHT INTO SMITH STREET PICK UP ALONG SMITH STREET
ALL COMMUTERS INTENDED TO BE CONVEY TO BEREA ROAD AND BEREA CENTRE THEN PROCEED TO (M13) BEREA ROAD PICK UP AND DROP-OFF
ALONG BEREA ROAD THEN TURN RIGHT INTO SSENWOOD ROAD PICK UP AND DROP-OFF AT MUSGRAVE CENTRE, PICK- UP AND DROP -OFF AND
PROCEED THEN TURN RIGHT INTO ST THOMAS ROAD PICK-UP AND DROP-OFF THEN TURN LEFT INTO MUSGRAVE ROAD AND PROCEED AND THEN
PICK-UP AND DROP-OFF ALONG THE WAY TILL MITCHELL PARK THEN TURN RIGHT INTO FLORIDA ROAD PICK-UP AND DROP-OFF AND
PROCEED INTO WINDERMERE ROAD, MITCHELL CIRCLE AND PICK-UP AND DROP-OFF THEN LEFT INTO 1ST AVE THEN LEFT INTO KENT ROAD, PICKUP AND DROP-OFF AT GAME CITY THEN TURN RIGHT INTO (R102) UMGENI ROAD PICK-UP AND DROP-OFF ALL COMMUTERS INTENDED TO BE
CONVEY INTO CITY CENTRE, TEACHERS CENTRE, KWAMASHU-RANK, NEWLANDS EAST TAXI RANK, WENTWORTH TAXI RANK AND THE WORKSHOP,
PROCEED INTO SOLDIERS WAY THEN PROCEED INTO GARDINER STREET THEN UFFS TIME PAINT 115 INTO ALIWAL STREET THEN LEFT INTO PINE STREET WHERE THE STARTING POINT IS SITUATED, RANK 115.

125

220B8Q220BFY00191367 - INTER - CITY TO KENSINGTON HIEGHTS (MORNINGSIDE)
FROM APPROVED TAXI RANK IN PINE STREET TURN LEFT INTO GARDINER STREET THEN TURN RIGHT INTO SMITH STREET THEN TURN RIGHT INTO
FIELD STREET PICK-UP ALL COMMUTERS INTENDED TO BE CONVEY TO KWAMASHU TAXI RANK, TEACHERS CENTRE, STANDARD BANK, NATAL
NEWSPAPERS, GAME CITY WINDERMERE CENTRE AND MORNINGSIDE AREA, THEN PROCEED INTO ALBERT STREET THEN PROCEED INTO 1ST AVE
PICK-UP AND DROP-OFF PROCEED TO MITCHEL CIRCLE RIGHT INTO BURMAN DRIVE PROCEED INTO ST.MATHIAS ROAD PICK-UP AND DROP-OFF THEN TURN LEFT INTO (R102) UMGENI ROAD THEN TURN LEFT INTO SORMAN DRIVE PROCEED INTO \$1.MATHIAS ROAD AND DRIVE AND DRIVE THEN TURN LEFT INTO (R102) UMGENI ROAD THEN TURN LEFT INTO SOLUBBURY ROAD THEN RIGHT INTO ST. MATHIAS ROAD AND BURMAN DRIVE LEFT GOODWILL DRIVE THEN TURN RIGHT INTO TREMATON. DRIVE PICK-UP AND DROP-OFF THEN TURN RIGHT INTO BURMAN DRIVE TO KENSINGTON HEIGHTS PICK-UP AND DROP-OFF THEN TURN LEFT INTO NORTH RIDGE ROAD THEN TURN LEFT INTO VALLEY VIEW ROAD AND TURN LEFT INTO TREMATON DRIVE PROCEED ALONG THE SAME ROUTE BACK TO CITY TILL EPSOM ROAD THEN PROCEED ACCORDING TO ROUTE(1) TO CITY CENTRE, PINE STREET TAXI RANK 115.



LGKZNG12-2019-JUN

REGION: ALL

1) Application Number: APP0112619

3) Applicant: MJ CAPTUIEX ID NO. 6612145216087

Association: AUSWENT TAXI ASSOCIATION

5) Existing Licence Holder: BA SEETHAL

ID NO. 6609190278087

7) Type of application: NORMAL TRANSFER

9) Vehicle Type: MINIBUS

11) Region: DURBAN CENTRAL

2) Gazette Number: LGKZNG12-2019-JUN

4) Applicant Address: 9 REIGER ROAD WENTWORTH 4052

6) Existing Licence Holder Address:

9 REIGER ROAD WENTWORTH

8) Operating Licence Number: LGKZN1303000420

10) 1 X 15 (SEATED) + 0 (STANDING)

12.1 2202JE21004B00053150 - WENTWORTH TO DURBAN METRO

FORWARD JOURNEY - WENTWORTH TO CITY

FROM WENTWORTH STARTING POINT TO RANK 53B IN DURBAN INTO ST. GERAN GROVE, RIGHT INTO TREASURE BEACH ROAD, LEFT INTO IPANEMA AVENUE, LEFT INTO OCEANDALE ROAD, RIGHT INTO TREASURE BEACH ROAD, RIGHT INTO MARINE DRIVE, LEFT INTO NERISSA ROAD, LEFT INTO HIGHBURY ROAD, INTO QUALITY STREET, LEFT INTO OGLE ROAD, RIGHT INTO RETREAT STREET, LEFT INTO ALABAMA ROAD, RIGHT INTO TARA ROAD, RIGHT INTO AMOORA ROAD, RIGHT INTO CYCAS ROAD, RIGHT INTO WHITEHEAD ROAD, LEFT INTO WIEST ROAD, LEFT INTO CROTON ROAD, RIGHT INTO AMOORA ROAD, INTO OLIVE GROVE, RIGHT INTO IXORA ROAD, RIGHT INTO ARALIA CRESCENT, INTO VICTOR LAWLER ROAD, LEFT INTO AUSTERVILLE DRIVE, INTO CHAMBERLAIN ROAD, LEFT INTO BLUFF ROAD, LEFT INTO SAGE ROAD, LEFT INTO MILNER STREET, LEFT INTO BALFOUR ROAD, INTO JACOBS ROAD, INTO BLAMEY ROAD, RIGHT INTO THE ON-RAMP TO THE SOUTHERN FREEWAY (M4), ALONG THE SOUTHERN FREEWAY, LEFT INTO THE OFF-RAMP TO MOORE ROAD, ALONG MOORE ROAD, RIGHT INTO WARWICK AVENUE - INTO RANK 53B IN WARWICK AVENUE.

1.1. RIGHT INTO ALICE STREET, RIGHT INTO GREY STREET, LEFT INTO COMMERCIAL ROAD, LEFT INTO FIELD STREET, RIGHT INTO PRINCE EDWARD STREET, RIGHT INTO SOLDIERS WAY AND PROCEED TO RANK 53B IN SOLDIERS-WAY.

12.2 2202JE21004R00053155 - RANK NO.53B IN WARWICK AVENUE TO ADDINGTON HOSPITAL AND RETURN FROM RANK NO.53B IN WARWICK AVENUE TO ADDINGTON HOSPITAL AND RETURN INTO MARKET LINK ROAD, RIGHT INTO MARKET ROAD, LEFT INTO WEST STREET, RIGHT INTO POINT ROAD, LEFT INTO SOUTH BEACH AVENUE/BELL STREET - LEFT INTO PRINCE STREET, INTO GILLESPIE STREET LEFT INTO ERSKINE TERRACE, ALONG ERSKINE TERRACE, LEFT INTO RUTHERFORD STREET, RIGHT INTO GILLESPIE STREET - LEFT INTO WEST STREET, LEFT INTO FAREWELL STREET, RIGHT INTO SMITH STREET, RIGHT INTO WARWICK AVENUE, INTO RANK 53B IN WARWICK AVENUE.

12.3 2202JE21004R00053153 - CITY TO WENTWORTH

RETURN JOURNEY FROM EACH RANK - CITY TO WENTWORTH 2.1 RETURN ROUTE NO.1.

FROM RANK NO.53B IN SOLDIERS WAY TO WENTWORTH ALONG SOLDIERS WAY, INTO GARDINER STREET, RIGHT INTO VICTORIA EMBANKMENT, INTO THE ON-RAMP TO THE SOUTHERN FREEWAY (M4), ALONG THE SOUTHERN FREEWAY, LEFT INTO JACOBS OFF-RAMP, LEFT INTO QUALITY STREET, RIGHT INTO AUSTERVILLE DRIVE, LEFT INTO VICTOR LAWLER ROAD, INTO ARALIA CRESCENT, LEFT INTO INTO ANDA ROAD, LEFT INTO CROTON ROAD, RIGHT INTO WIEST ROAD, RIGHT INTO WHITEHEAD ROAD, LEFT INTO CYCAS ROAD, LEFT INTO AMOORA ROAD, LEFT INTO TARA ROAD, LEFT INTO ALABAMA ROAD, RIGHT INTO RETREAT STREET, LEFT INTO OGLE ROAD, RIGHT INTO QUALITY STREET, INTO HIGHBURY ROAD, RIGHT INTO NERRISA ROAD, RIGHT INTO MARINE DRIVE, LEFT INTO TREASURE BEACH ROAD, LEFT INTO CCEANDALE ROAD, RIGHT INTO TREASURE BEACH ROAD, LEFT INTO ST. GERAN GROVE, TO THE END POINT AT HAWAII PLACE.

RETURN ROUTE NO.2.

FROM RANK NO.53B IN WARWICK AVENUE TO WENTWORTH INTO MARKET LINK ROAD, RIGHT INTO MARKET ROAD, INTO WILLIAMS ROAD, LEFT INTO MOORE ROAD, INTO THE ON-RAMP TO THE SOUTHERN FREEWAY (M4), ALONG THE SOUTHERN FREEWAY, LEFT INTO CLAIRWOOD/JACOBS OFF-RAMP, ALONG JACOBS ROAD, INTO BALFOUR ROAD, LEFT INTO PHILLIP FRAME STREET, INTO HIME STREET, LEFT INTO LAWLEY STREET, RIGHT INTO QUALITY STREET, RIGHT INTO AUSTERVILLE DRIVE, LEFT INTO VICTOR LAWLER ROAD, INTO ARALIA CRESCENT, LEFT INTO IXORA ROAD, LEFT INTO OLIVE GROVE, INTO AMOORA ROAD, LEFT INTO CROTON ROAD, RIGHT INTO WIEST ROAD, RIGHT INTO WHITEHEAD ROAD, LEFT INTO CYCAS ROAD, LEFT INTO AMOORA ROAD, LEFT INTO TARA ROAD, LEFT INTO ALABAMA ROAD, RIGHT INTO RETREAT STREET, LEFT INTO OGLE ROAD, RIGHT INTO QUALITY STREET, INTO HIGHBURY ROAD, RIGHT INTO NERRISA ROAD, RIGHT INTO MARINE DRIVE, LEFT INTO TREASURE BEACH ROAD, LEFT INTO CCEANDALE ROAD, RIGHT INTO IPANEMA AVENUE, RIGHT INTO TREASURE BEACH ROAD, LEFT INTO ST. GERAN GROVE, TO THE END POINT AT HAWAII PLACE.



LGKZNG12-2019-JUN

REGION: ALL

	Province of Kwazulu-Natal				
1)	Application Number: APP0112621	2)	Gazette Number: LGKZNG12-2019-JUN		
3)	Applicant: ZP SHANGE ID NO. 5802205360088 Association: HIGHFLATS TAXI ASSOCIATION	4)	Applicant Address: SPRINGVALLE LOCATION HIGHFLATS 3306 3306		
5)	Existing Licence Holder: M KHOZA ID NO. 4107085271087	6)	Existing Licence Holder Address: P.O BOX 298 IXOPO KWA ZULU NATAL		
			3276		
7)	Type of application: NORMAL TRANSFER	8)	Operating Licence Number: LGKZN0503000188		
9)	Vehicle Type: MINIBUS	10)	1 X 13 (SEATED) + 0 (STANDING)		
11)	Region: SISONKE				
12.1	2100HE22066O10048952 - HIGHFLATS TO HLOKOZI FROM HIGHFLATS TAXI RANK INTO R612, TURN INTO AND ALONG F	P73 TO HLOKOZI	TAXI RANK AND RETURN ALONG THE SAME ROUTE.		
12.2	2100HE21004R10048948 - HIGHFLATS TO DURBAN FROM HIGHFLATS TAXI RANK, TURN LEFT INTO R612 AND PROCEE ALONG THE (M4) SOUTHERN FREEWAY, TURN LEFT INTO MOORE I TAXI RANK AS FOLLOWS: FROM SYDNEY ROAD TAXI RANK, RIGHT INTO CANBERRA ROAD O	ROAD AND PROC	CEED TO RANK 100A IN SYDNEY ROAD AND RETURN TO HIGHFLATS		
	IN THE OPPOSITE DIRECTION TO HIGHFLATS TAXI RANK.	N WIC DONALD N	OAD, NIGHT INTO GALE STREET AND PROCEED AS FER ROUTE I		
	INBOUND ROUTE SAME AS ROUTE 1 UP TO M4 THEN: LEFT INTO SMITH STREET OR I AND PROCEED TO ETNA ROAD TAXI RANK, AND RETURN SUBSTAN				
12.3	2100HE2100H310048949 - HIGHFLATS TO PIETERMARITZBURG FROM HIGH FLATS TAXI RANK, RIGHT INTO AND ALONG R612, TUR RICHMOND AND RETURN TO R56 AND PROCEED TO PIETERMARIT. ROAD, LEFT INTO COMMERCIAL ROAD, RIGHT INTO LONGMARKET STREET, RIGHT INTO BOSCHOFF STREET, RIGHT INTO LOOP STRE ROUTE IN THE OPPOSITE DIRECTION.	ZBURG, ENTERIN STREET, LEFT IN	NG PIETERMARITZBURG ALONG RICHMOND ROAD, ALEXANDRA		
12.4	2100HE22069U10048950 - HIGHFLATS TO IXOPO FROM HIGHFLATS TAXI RANK INTO ALONG R612 TO IXOPO, LEFT IN HIGHFLATS TAXI RANK ALONG THE SAME ROUTE.	NTO MAIN STREE	ET TO THE IXOPO TAXI RANK IN MAIN STREET AND RETURN TO		
12.5	2100HE22066O10048951 - HIGHFLATS TO UMZINTO				
	FROM HIGHFLATS TAXI RANK, TURNS LEFT INTO R612 AND PROCE	ED TO UMZINTO	TAXI RANK AND RETURN ALONG THE SAME ROUTE.		
12.6	2100HE22066V10048953 - HIGHFLATS TO ST FAITHS.				
	1				

FROM HIGHFLATS TAXI RANK TO ST FAITHS TAXI RANK ALONG P68 AND RETURN.



LGKZNG12-2019-JUN

REGION: ALL

Gazette Number: LGKZNG12-2019-JUN

Existing Licence Holder Address:

1 X 15 (SEATED) + 0 (STANDING)

Operating Licence Number: LGKZN1303001389

Applicant Address:

01 GILLA CLOSE DUNSTABLE ROAD

RESERVIOUR HILLS

D935 SIHLOBO ROAD KWAMASHU KWAZULU NATAL

4360

Application Number: APP0112636 1)

Applicant: SA SITHOLE 3) ID NO. 6802235559088

Association: RESERVOIR HILLS TAXI ASSOCIATION

Existing Licence Holder: AT THABETHE 5)

ID NO. 6907105834089

Type of application: NORMAL TRANSFER

9) Vehicle Type: MINIBUS 11)

7)

12.1

Region: DURBAN CENTRAL

2206L821004R00049199 - RESERVOIR HILLS TO DURBAN METRO 2206L821004R00049199 - HESERVOIR HILLS 10 DURBAN ME IND FROM RESERVOIR HILLS (DUNKELD ROAD, BLAIR ATHOL ROAD, LEFT INTO PITLOCHRY ROAD, INTO VARSITY DRIVE, LEFT INTO MOUNTBATTEN DRIVE, RIGHT INTO UMGENI ROAD (M19), RIGHT INTO ALPINE ROAD, INTO BRICKFIELD ROAD (RESTRICTED FROM PICKING UP ON FORWARD LEG ALONG ALPINE ROAD AND BRICKFIELD ROAD) (RESTRICTED FROM SETTING DOWN ON RETURN LEG ALONG ALPINE ROAD AND BRICKFIELD ROAD) RIGHT INTO BEREA ROAD NORTH (TOLLGATE), INTO OLD DUTCH ROAD, INTO ALICE STREET, RIGHT INTO GREY STREET, LEFT INTO COMMERCIAL ROAD AND PROCEED

2)

4)

6)

8)

10)

TO RANK 81, ON COMMERCIAL ROAD CORNER FIELD STREET, AND RETURN, RIGHT INTO GARDNER STREET, RIGHT INTO PINE STREET AND PROCEED TO WESTERN FREEWAY AND RETURN TO STARTING POINT ALONG THE SAME ROUTE IN REVERSE.

12.2 2206L821004R00049200 - RESERVOIR HILLS TO DURBAN METRO

22006210049100049200 - RESERVOIR HILLS TO DORDAN METRO
I.FROM RESERVOIR HILLS (DUNKELD ROAD), INTO ANNET DRIVE, INTO SHANNON DRIVE, LEFT INTO MOUNTBATTEN DRIVE, INTO QUARRY ROAD
WEST, RIGHT INTO O'FLAHERTY ROAD, INTO CLARE ROAD, INTO RANDLES ROAD, INTO THE WESTERN FREEWAY (N3), INTO BEREA ROAD NORTH
(TOLLGATE), INTO OLD DUTCH ROAD, INTO ALICE STREET, RIGHT INTO GREY STREET, LEFT INTO COMMERCIAL ROAD AND PROCEED TO RANK 81 ON COMMERCIAL ROAD AND RETURN, RIGHT INTO GARDNER STREET, RIGHT INTO PINE STREET AND PROCEED TO WESTERN FREEWAY AND RETURN TO THE STARTING POINT ALONG THE SAME ROUTE IN REVERSE.

12.3 2206L821004R00049201 - RESERVOIR HILLS TO DURBAN METRO

22061821004H00049201 - RESERVOIR HILLS TO DORBAN METHO
FROM RESERVOIR HILLS (DUNKELD ROAD), INTO ANNET DRIVE, INTO SHANNON DRIVE, RIGHT INTO DUNKELD ROAD, LEFT INTO BLAIR ATHOL ROAD,
LEFT INTO PITLOCHRY ROAD, INTO VARSITY DRIVE, MOUNTBATTEN DRIVE, RIGHT INTO UMGENI ROAD (M19), ALONG UMGENI ROAD, INTO SOLDIERS
WAY, RIGHT INTO PINE STREET, RIGHT INTO ALBERT STREET, RIGHT INTO COMMERCIAL ROAD AND PROCEED TO RANK 81 ON COMMERCIAL ROAD AND RETURN, LEFT INTO FIELD STREET, INTO UMGENI ROAD AND PROCEED TO STARTING POINT ALONG THE SAME ROUTE IN REVERSE



LGKZNG12-2019-JUN

REGION: ALL

Application Number: APP0112643 1)

> Applicant: MC MFUPHI ID NO. 7207065505087

3)

5)

11)

Association: NTUZUMA TAXLASSOCIATION

Gazette Number: LGKZNG12-2019-JUN 2)

Applicant Address: 4) P369 KWAMASHU MPANGELE

4360

Existing Licence Holder Address: 6)

7) Type of application: NEW OPERATING LICENCE

Existing Licence Holder: NOT APPLICABLE

Vehicle Type: MINIBUS TAXI 9)

ID NO. NOT APPLICABLE

Region: GREATER NORTH

8) Operating Licence Number: LGKZN1403000916

1 X 9-16 (SEATED) + 0 (STANDING) 10)

12.1 2206MY2206SA00049298 - NTUZUMA TO PHOENIX (UMHLANGA)

> FROM THE STARTING POINT (ITHENDELE DRIVE TAXI RANK)NEAR KWANOZAZA SHOPPING CENTRE ALONG ANY OF THE INNER CIRCLE ROUTES 1 TO 4 WITHIN NTUZUMA TOWNSHIP ALONG ITHENDELE DRIVE LEFT INTO NTUZUMA ACCESS ROAD INTO INDUSTRIAL PARK ROAD LEFT INTO PHOENIX HIGHWAY RIGHT INTO INTO M41 LEFT INTO UMHLANGA ROCKS DRIVE INTO LIGHTHOUSE ROAD LEFT INTO TANAGER WAY RIGHT INTO LAGOON DRIVE RIGHT INTO LIGHT HOUSE ROAD LEFT INTO AN ON RAMP TO THE M4 RIGHT INTO ARGYLE ROAD LEFT INTO UMGENI ROAD LEFT INTO UMGENI ROAD AND PROCEED TO THE RANK (S) AS PER ANY OF THE ROUTES (1.1 TO 1.5) ALTERNATIVE ROUTE ALONG THE M25 LEFT INTO THE N2 RIGHT INTO THE M41 AND PROCEED AS PER THE ABOVE ROUTE.

12.2 2206S92206MY00049300 - KWAMASHU TO NTUZUMA

> FROM KWAMASHU MAIN TAXI RANK ON MALANDELA ROAD, INTO BHEJANE ROAD, LEFT INTO NYALA ROAD, INTO ITHENDELE DRIVE AND PROCEED TO THE INNER CIRCLE ROUTES WITHIN NTUZUMA AND TO THE RANK ON ITHENDELE DRIVE NEAR BHEKUZULU DRIVE. 6.1.1 ALTERNATIVE ROUTE

> FROM KWAMASHU MAIN TAXI RANK ON MALANDELA ROAD, INTO BHEJANE ROAD, LEFT INTO NYALA ROAD, INTO UNDIYAZANA GROVE, INTO INGCEBO DRIVE, RIGHT INTO IBHUCU DRIVE, RIGHT INTO UMBHALANE, RIGHT INTO IHOBHE AVENUE, LEFT INTO ITHENDELE DRIVE AND PROCEED TO THE INNER CIRCLE ROUTES WITHIN NTUZUMA TAKE-OUT AND TO THE END POINT ON ITHENDELE DRIVE NEAR BHEKUZULU DROVE.

10 THE INNER CIRCLE ROUTES WITHIN N 1020MA TAKE-OUT AND TO THE END POINT ON THENDELE DRIVE NEAR BHEKUZULU DROVE.
6.2. BESTER'S TAXI RANK TO NTUZUMA
FROM BESTER'S TAXI RANK, LEFT INTO NTUZUMA ACCESS ROAD, RIGHT INTO ITHENDELE DRIVE AND PROCEED TO ANY OF THE INNER CIRCLE
ROUTE(S) 1 TO 4 ABOVE, AND TO THE END POINT ON ITHENDELE DRIVE AND BHEKUZULU DRIVE TAXI RANK.
6.3. KWAMASHU CROSSROADS TO NTUZUMA
FROM KWAMASHU CROSSROADS TAXI RANK, LEFT INTO MALANDELA ROAD, LEFT INTO KWAMASHU HIGHWAY (M25), LEFT INTO NTUZUMA ACCESS
ROAD, RIGHT INTO ITHENDELE DRIVE AND PROCEED TO ANY OF THE INNER CIRCLE ROUTE(S) 1 TO 4 ABOVE, UNTIL THE END POINT ON ITHENDELE
NEAR BHEKUZULU DRIVE TAXI RANK.

12.3

2206MY21004R00049295 - NTUZUMA TO DURBAN FROM ITHENDELE DRIVE TAXI RANK NEAR KWANOZAZA SHOPPING CENTRE ALONG ANY OF ROUTES (S) 1 TO 4 ABOVE INTO NTUZUMA ACESS ROAD RIGHT INTO KWAMASHU HIGHWAY (M25) INTO NORTH COAST ROAD INTO UMGENI ROAD (PROCEED TO SOLDIER'S WAY AND TO SOLDIER'S WAY TAXI RANK OR RIGHT INTO LEOPOLD STREET RIGHT INTO WARWICK AVENUE INTO CENTENARY ROAD AND PROCEED TO CENTENARY ROAD TAXI RANK.

FROM ITHENDELE DRIVE TAXI RANK NEAR KWANOZAZA SHOPPING CENTRE ALONG ANY OF THE INNER CIRCLE ROUTES WITHIN NTUZUMA AS PER ROUTES 1 TO 4 ABOVE INTO KWAMASHU HIGHWAY(M25) RIGHT INTO THE N2 LEFT INTO INANDA ROAD (M21) INTO SEA COW LAKE ROAD RIGHT INTO NORTH COAST ROAD AND PROCEED TO THE END POINTS AS IN 1.1 ABOVE.

FROM THE STATING POINT IN 1.1 ABOVE INTO KWAMASHU HIGHWAY (M25 RIGHT INTO THE N2 LEFT INTO INANDA ROAD (M21) OFF RAMP LEFT INTO UMGENI ROAD (M19) ALONG UMGENI ROAD AND PROCEED TO THE END POINTS AS IN 1.1

FROM THE STARTING POINT IN 1.1 AROVE INTO KWAMASHU HIGHWAY RIGHT INTO THE N2 ALONG THE N2 LEFT INTO THE N3 ALONG THE N3 INTO OLD DUTCH ROAD (LEFT INTO CENTENARY ROAD AND PROCEED TO CENTENARY ROAD TAXI RANK OR INTO ALICE STREET RIGHT INTO SOLDIER'S WAY AND PROCEED TO SOLDIER'S WAY TAXI RANK.

FROM THE STARTING POINT IN 1.1 ABOVE INTO KWAMASHU HIGHWAY (M25) INTO NORTH COAST ROAD INTO UMGENI ROAD LEFT INTO ARGYLE ROAD RIGHT INTO BRICKHILL ROAD INTO POINT ROAD RIGHT INTO BAY TERRACE RIGHT INTO STANGER STREET LEFT INTO ORDNANCE ROAD LEFT INTO SOLDIER'S WAY RIGHT INTO QUEEN STREET RIGHT INTO FIELD STREET AND PROCEED TO SOLDIER'S WAY TAXI RANK OR INTO LEOPOLD STREET RIGHT INTO WARWICK AVENUE INTO CENTENARY ROAD AND PROCEED TO CENTENARY ROAD TAXI RANK.

12.4 2206MY2206RK00049296 - NTUZUMA TO PINETOWN

> FROM THE STARTING POINT ON ITHENDELE DRIVE NEAR KWANOZAZA SHOPPING CENTRE ALONG ANY OF THE INNER CIRCLE ROUTES 1 TO 4 WITHIN NTUZUMA TOWNSHIP ALONG ITHENDELE DRIVE LEFT INTO NTUZUMA ACCEDD ROAD RIGHT INTO KWAMASHU HIGHWAY (M25) TURN RIGHT INTO THE N2 ALONG THE N2 LEFT INTO INANDA ROAD (M21) OFF RAMP RIGHT INTO UMGENI ROAD (M19) INTO ST JOHNS AVENUE RIGHT INTO OLD MAIN ROAD LEFT INTO MOODIE STREET RIGHT INTO HILL STREET AND PROCEED TO THE END POINT ON HILL STREET.

> FROM THE STARTING POINT ABOVE ALONG THE ROUTES INDICATED ABOVE RIGHT INTO THE N2 ALONG THE N2 INTO THE N3 INTO THE M13 RIGHT INTO OLD MAIN ROAD RIGHT INTO MOODIE STREET RIGHT INTO HILL STREET AND PROCEED TO THE END POINT ON HILL STREET.

FROM THE STARTING POINT ABOVE ALONG THE ROUTES INDICATED ABOVE RIGHT INTO UMGENI ROAD (M19) ALONG THE M19 RIGHT INTO OTTO VOLEK ROAD LEFT INTO SHEPSTONE ROAD LEFT INTO REGENT STREET RIGHT INTO CHELSEA AVENUE LEFT INTO CHELSEA AVENUE LEFT INTO ESCOM ROAD RIGHT INTO OLD MAIN ROAD RIGHT INTO TRAFFORD ROAD LEFT INTO HILLCLIMB ROAD LEFT INTO KYALAMI ROAD INTO CIRCUIT ROAD LEFT INTO MALCOLM ROAD LEFT INTO ALBERT ROAD LEFT INTO ALEXANDER ROAD LEFT INTO OLD MAIN ROAD RIGHT INTO MOODIE STREET RIGHT INTO HILL STREET AND PROCEED TO THE TAXI RANK ON HILL STREET.



LGKZNG12-2019-JUN REGION: ALL

12.5 2206MY2206U200049297 - NTUZUMA TO VERULAM

FROM THE STARTING POINT (ITHENDELE DRIVE TAXI RANK) NEAR KWANOZAZA SHOPPING CENTRE ALONG ANY OF THE INNER CIRCLE ROUTES WITHIN NTUZUMA TOWNSHIP ALONG ITHENDELE DRIVE LEFT INTO NTUZUMA ACCESS ROAD RIGHT INTO KWAMASHU HIGHWAY (M25) ALONG THE M25 LEFT INTO R102 PASS WHITE HOUSE SHOPPING CENTRE ALONG R102 RIGHT INTO WICK STREET LEFT INTO IRELAND STREET AND PROCEED TO AN APPROVED TAXI RANK ON IRELAND STREET.

ALTERNATIVE ROUTE

ALONG THE SAME ROUTE ABOVE INTO NTUZUMA ACCESS ROAD INTO INDUSTRIAL PARK ROAD LEFT INTO PHOENIX HIGHWAY LEFT INTO R102 AND PROCEED TO VERULAM AS PER THE ABOVE ROUTE.

RESTRICTION: NO PICKING UP OF PASSENGERS ON PHOENIX HIGHWAY

12.6 21004R2206MY00049299 - DURBAN TO NTUZUMA

FROM SOLDIER'S WAY TAXI RANK RIGHT INTO FIELD STREET INTO ALBERT STREET INTO UMGENI ROAD INTO NORTH COAST ROAD INTO KWAMASHU HIGHWAY (M25) LEFT INTO NTUZUMA ACCESS ROAD ALONG NTUZUMA ACCESS ROAD RIGHT INTO ITHENDELE DRIVE AND PROCEED TO NTUZUMA ALONG ANY OF THE INNER CIRLE ROUTES WITHIN NTUZUMA.

FROM CENTENARY ROAD TAXI RANK RIGHT INTO MARKET ROAD LEFT INTO ALICE STREET LEFT INTO ALBERT STREET INTO UMGENI ROAD INTO NORTH COAST ROAD INTO KWAMASHU HIGHWAY (M25) AND PROCEED TO THE END POINT ALONG ROUTES IN 5.1 ABOVE.

FROM SOLDIER'S WAY TAXI RANK RIGHT INTO FIELD STREET LEFT INTO LEOPOLD STREET INTO CANONGATE ROAD OR FROM CENTENARY ROAD TAXI RANK RIGHT INTO MARKET ROAD RIGHT INTO LEOPOLD STREET INTO CANONGATE ROAD INTO THE WESTERN FREEWAY (N3) INTO THE N2 LEFT INTO KWAMASHU HIGHWAY (M25) AND PROCEED TO THE END POINT ALONG ROUTES IN 5.1 ABOVE.

12.7 2206MY220B8S00201401 - NTUZUMA TO BRIDGE CITY

FROM NTUZUMA TAXI RANK THEN ITHENDELE DRIVE TAXI RANK NEAR ENGINE GARAGE ALONG NTUZUMA INNER CIRCLE AND NTUZUMA ACCESS ROAD PICK AND DROP AND RETURN NTUZUMA ACCESS TO BRIDGE CITY BOULEYARD TURN RIGHT TO IQOLA ROAD STRAIGHT UP TO BRIDGE CITY RANK

ALTERNATIVE ROUTE TURN RIGHT ISIMBA AVENUE, TURN LEFT UFUDU,TURN RIGHT TO NOGWAJA STREET TURN LEFT IBULULU AVENUE TURN RIGHT IMVUMI CRESCENT TURN RIGHT AT THE ROBOT TO BHEJANE STREET, TURN RIGHT INGWE LANE, TURN RIGHT INGWE LANE, TURN RIGHT IMBABALA LANE TURN RIGHT UNOGWAJA STREET DOWN TO BRIDGE CITY PARKING TURN RIGHT INKUNZANA ROAD TURN RIGHT INDLANZI LANE PICK AND RETURN ALONG THE SAME ROUTE.

MUNICIPAL NOTICES • MUNISIPALE KENNISGEWINGS

MUNICIPAL NOTICE 86 OF 2019



UMHLABUYALINGANA MUNICIPALITY

PUBLIC NOTICE NO: 02 2019/2020

Notice is hereby given in terms of Municipal Property Rates Act and Regulations no 6 of 2004 and amended act of 2014 and relevant regulations governing the municipalities, Umhlabuyalingana Local municipality has adopted municipal tariffs on the 30 May 2019, Resolution no: UMHC 221 of 2018/2019.

FINAL MUNICIPAL TARIFFS 2019/20

1.1 Municipal Property Rates

0.0077 Cent in a Rand
0.0087 Cent in a Rand
0.0025 Cent in a Rand
Exempted
Exempted
0.0154 Cent in a Rand
0.0025 Cent in a Rand
Exempted
R150.00

1.2 Tender documents

1.2.1 Tender documents	R500.00 vat incl

Enquires: MR NPE MYENI

Refuse Removal Tariffs:

Cost of collection depends on the number of bins or skips bins allocated per site. Collections thus far is deemed to be once a week.

1. Business Refuse:	Price	Monthly (4 x collection)
(i)Where refuse is accumulated for collection in approved receptacles:		<u>I</u>
-per bin/drum	R59.50 each	R238.00
-per 2.5 skip bin	R657.40 each	R2 629.60
2. Schools, benevolent societies and institutions:		
(i) Per bin/drum	R 41.80 each	R167.20
(ii) per 2.5 skip bin	R358.60 each	R1 434.40
3. Garden, Hospitals or other bulky refuse from other than trade and manufacturing premises:		
- Per bin/drum	R59.50 each	R238.00
- per 2.5 skip bin	R717.20 each	R2 868.80
4. Domestic refuse (for an amount of services deemed necessary by the Council) in all areas		
(i) Per dwelling house per month or part thereof	R179.30	R179.30

(ii) Per complex (regardless of number of units) per month or part thereof	R358.60	R358.60
5. Clients collecting refuse with their own vehicles		
(ii) Per load of tone/s or part thereof	R239 per load	R239.00

Facilities Tariffs

Hall Hire: R500.00

Awareness campaigns will be free if organized by government departments and other stakeholders which work with KZN271.

Traffic Department Tariffs

Umhlabuyalingana Municipality will adopt tariffs as gazetted by KZN Department of transport

Library Tariffs

Name		VAT
1.	Copies :black and white Copies: color	R0.50
		R1.00
2.	Printing: Leaners: black and white Adult's	R1.00
		R2.00
	Printing: Color(Learners	
	Printing: Color (Adult	
		R2.00
		R3.00
3.	Laminating	R6.00
4.	Overdue items	R1.00 per book per week: fines are determined by the system
5.	Lost membership: Juveniles Adults	R5.00
		R10.00
6.	Bookings- NGO'S	R250.00
7.	Loss of books	It's based on the price of a book and it's deposited on DAC account.

Disaster Tariffs

	FIRE SERVICES	Excluding VAT	Including VAT
1.	Attendance at fire in residential /non –profit premises	No charge	No charge
2.	Attendance at fire in commercial or industrial premises	R1000.00	R1150.00

3.	Attendance at private vehicle	R400.00	R445.00
4.	Attendance at good vehicle or other transportation	R1000.00	R1150.00
5.	Attendance at grass ,bush or rubbish	No charge	No charge
6.	Attendance at any grass, bush ,garden refuse or rubbish fire caused by malicious act or omission ,negligence or disregard of any law	R1000.00	R1150.00
7.	Attendance at any malicious false call caused by any malicious act or omission negligence or disregard of any law.	R2000.00	R2300.00
8.	Event management safety services /monitoring	R200.00 pp hour	R230,00 per person/per hour

Enquiries: ST Shange

LIST OF LED TARRIFS FOR 2018-19

PROGRAMME	PROJECT	VALUE	PERIOD	
Informal trading	formal trading Manguzi Market Rental R300.00		Every month for a one year renewable contract	
Informal trading	Informal Trading permit	R100,00	Once a year, renewable	
Informal trading	Special permit	R230,00	One to three days	
		R350,00	Once month	
Business licensing	Business trading license	R230,00	Once on registration	
Business licensing	Penalty for Late business license renewal	R50,00	Every month after expiry date of license	
DESCRIPTION OF OFFENCE	DESCRIPTION OF OFFENCE			
Trading without license			R1000.00	
Hawking meal without license			R1000.00	
Trading contrary to terms and conditions of lic	R1000.00			
Fail to produce a license on request by an authorized officer or inspector			R1000.00	
Fail to comply with a condition imposed on license			R1000.00	
Willfully disturb the proceedings of a licensing authority of committee of willfully threatens, hinders or obstruct a licensing authority and its staff or a member/officer in performance of his duties or the exercise of his power			R1000.00	
Knowingly furnishes false or misleading information or make a statement which is false or misleading		R1000.00		
Threatens or willfully hinders or obstructs an inspector or fails, refuse to comply with a lawful demand made by him			R1000.00	
Willfully provide false or misleading information to a licensing authority, an appeal committee or any of its members			R1000.00	

	TOWN PLANNING PROPOSED APPLICATION TARIFFS	Proposed Tariff Excl Vat	Proposed Tariff incl Vat
1	CATEGORY 1 APPLICATIONS (MPT)		
1.1	Consideration for approval of subdivisions/consolidations	R2020.00	R2100.00
1.2	Township establishment: 0 – 20 erven Plus tariff per erf in addition to the first 20 erven.	R2020.00	R2100.00
		+	+
		R50.50 PER ERF	R52.50 PER ERF
1.3	Rezoning Applications	R2020	R2100.00
1.4	Special Consent Special Consen	R2020.00	R2100.00
1.5	Removal of Restrictive Conditions of Title	R2020.00	R2100.00
1.6	Amendment or cancellation in whole or in part of a general plan.	R2020.00	R2100.00
1.7	Permanent Closure of Public Streets / Open Spaces – Administration Fee	R2020.00	R2100.00
1.8	Any consent or approval required in terms of a condition of title, a condition of establishment of a	R2020.00	R2100.00
	township or condition of an existing scheme or land use scheme.		
2	CATEGORY 2 APPLICATIONS (AUTHORISED OFFICIAL)	R2020.00	R2100.00
2.1	Processing of Building Plans in terms of the NBR and Town Planning Clauses	R2020.00	R2100.00
2.2	Application for relaxation of building line in terms of Town Planning Clauses	R2020.00	R2100.00
2.3	Zoning certificate	R2020.00	R2100.00
2.4	Special Consent	R2020.00	R2100.00
2.5	Removal of Restrictive Conditions of Title	R2020.00	R2100.00
2.6	Amendment or cancellation in whole or in part of a general plan.	R2020.00	R2100.00
2.7	Encroachments – Administration Fee (excluding costs for any building line relaxation applications, possible leases, amendment of Title Deeds or fines)	R2020.00	R2100.00
2.0	,	D2020.00	D2400.00
2.8	Temporary Closure of Public Streets / Open Spaces – Administration Fee	R2020.00	R2100.00 R2100.00
2.9	Administration of SPLUMA Applications: Land Development Applications / Development outside of scheme areas	D2020.00	_
2.10		R2020.00	R2100.00
2.11	Town Planning Applications – Advertisement Costs (if applicable) OTHER TARIFFS AS PER SPECIFIC NEED (EXAMPLES: AUTHORISED OFFICIAL)	R2020.00	R2100.00
3.1	Hearings		
3.2	Fines – as per SPLUMA Regulations		
3.3	Government Gazette notices (only in case where LM will publish)	R3030.00	R3150.00
3.4	Hard copy of SDF	R1515.00	R1575.00
3.5	Hard copy of Land Use Regulations	R303.00	R315.00
3.6	Printing costs:	N303.00	K313.00
3.7	Customized product compilation fee (DVD / CD of e.g. SDF / LUS)	R202.00	R210.00
3.8	Extension of approval timeframes	R303.00	R315.00
3.8	Outdoor Advertising Bill boards	R3535.00	R3675.00
3.10		R30.30 per	R31.30 per
3.10	Temporary advertising signs: Banners for advertising functions or events	24Hours	24Hours
3.11	Posters/advertisements referring to political meetings on self-provided holders/ fixed to lamp posts	R30.30 per 24Hours	R31.30 per 24Hours
3.12	Erection of self-manufactured direction signs or advertisement boards	R 404.00 per annum	R420.00 per annum

Enquiries: MS Qwabe 4-11

MUNICIPAL NOTICE 87 OF 2019



RATES BY-LAWS

FINAL 2019-2020

APPROVED BY COUNCIL 31 MAY 2019 Council Resolution number: UMHLC

This gazette is also available free online at www.gpwonline.co.za

LIMHLARITYALINGANA LOCAL MIINICIPALITY

2018-2019

Table of Contents

PREAMBLE
1. DEFINITIONS
2. OBJECTS
3. ADOPTION AND IMPLEMENTATION OF RATES POLICY
4. CONTENTS OF A RATE POLICY
5. ENFORCEMENT OF THE RATES POLICY
6 SHORT TITLE AND COMMENCEMENT

MUNICIPAL PROPERTY RATES BY-LAW FOR 2017/2018 FINANCIAL YEAR

PREAMBLE

WHEREAS section 229(1) of the Constitution requires a municipality to impose rates on property and surcharges on fees for the services provided by or on behalf of the municipality.

AND WHEREAS section 13 of the Municipal Systems Act read with section 162 of the Constitution require a municipality to promulgate municipal bylaws by publishing them in the gazette of the relevant province.

AND WHEREAS section 6 of the Local Government: Municipal Property Rates Act, 2004 requires a municipality to adopt by-laws to give effect to the implementation of its property rates policy; the by-laws may differentiate between the different categories of properties and different categories of owners of properties liable for the payment of rates;

NOW THEREFORE BE IT ENACTED by the Council of the Umhlabuyalingana local Municipality, as follows:

1. DEFINITIONS

In this by-law, any word or expression to which a meaning has been assigned in the Local Government: Municipal Property Rates Act, 2004 (Act No. 6 of 2004), shall bear the same meaning unless the context indicates otherwise.

'Municipality' means Umhlabuyalingana Local Municipality

'Property Rates Act' means the Local Government: Municipal Property Rates Act, 2004 (Act No 6 of 2004);

'Rates Policy' means the policy on the levying of rates on rateable properties of the Umhlabuyalingana Local Municipality contemplated in chapter 2 of the Municipal Property Rates Act.

2. OBJECTS

The object of this by-law is to give effect to the implementation of the Rates Policy as contemplated in section 6 of the Municipal Property Rates Act.

3. ADOPTION AND IMPLEMENTATION OF RATES POLICY

- 3.1. The Municipality shall adopt and implement its Rates Policy consistent with the Municipal Property Rates Act on the levying of rates on rateable property within the jurisdiction of the municipality; and
- **3.2.** The Municipality shall not be entitled to levy rates other than in terms of its Rates Policy.

4. CONTENTS OF A RATE POLICY

The Rates Policy shall, inter alia:

- 4.1. Apply to all rates levied by the Municipality pursuant to the adoption of its Annual Budget;
- 4.2. Comply with the requirements for:
- 4.2.1. the adoption and contents of a rates policy specified in section 3 of the Act;
- 4.2.2. the process of community participation specified in section 4 of the Act; and

- 4.2.3. the annual review of a Rates Policy specified in section 5 of the Act.
- 4.3. Provide for principles, criteria and implementation measures that are consistent with the Municipal Property Rates Act for the levying of rates which the Council may adopt; and
- 4.4. Provide for enforcement mechanisms that are consistent with the Municipal Property Rates Act and the Local Government: Municipal Systems Act, 2000 (Act No. 32 of 2000).

5. ENFORCEMENT OF THE RATES POLICY

The Municipality's Rates Policy shall be enforced through the Credit Control and Debt Collection Policy and any further enforcement mechanisms stipulated in the Act and the Municipality's Rates Policy.

6. SHORT TITLE AND COMMENCEMENT

This By-law is called the Municipal Property Rates By-law, and takes effect on 1 July 2019.

7–11

MUNICIPAL NOTICE 89 OF 2019

DANNHAUSER LOCAL MUNICIPALITY (KZ - 254)

8 Church Street Private bag X1011 Dannhauser 3080



Telephone: (034) 621 2666
Facsimile: (034) 621 3114
municipalmanagar@dannhauser.gov.z

municipalmanager@dannhauser.gov.za

RESOLUTION ON LEVYING PROPERTY RATES IN TERMS OF SECTION 14 OF THE LOCAL GOVERNMENT: MUNICIPAL PROPERTY RATES ACT, 2004. (ACT NO. 6 of 2004).

MUNICIPAL NOTICE NO: 25/06/2019

DANNHAUSER MUNICIPALITY

RESOLUTION LEVYING PROPERTY RATES FOR THE FINANCIAL YEAR 1 JULY 2019 TO 30 JUNE 2020

Notice is hereby given in terms of section 14(1) and (2) of the Local Government: Municipal Property Rates Act, 2004; that the Council resolved by way of council resolution number 12.1 to levy the rates on property reflected in the schedule below with effect from 1 July 2019

Category of property	Cent amount in the	Cent amount in the	
	Rand determined	Rand determined for	
	for the relevant	the relevant	
	property category	property category	
	2017/18 FY	2018/19 FY	
	Increased by	INCREASED BY 5.3%	
	5.3%		
Agricultural Property used for	0.0035	0.0037	
agricultural purporse			
Agricultural Properties Used for other	0.0462	0.0486	
business and commercial purposes			
Small Holdings used for	0 .0035	0 .0037	
agricultural/residential purposes			
Small holdings used for business /	0.0462	0.0486	
commercial/industrial purposes			

Business and Commercial	0.0462	0.0486
properties(with residential usage)		
Business and Commercial Properties	0.0462	0.0486
Industrial Properties	0.0463	0.0488
Informal settlements	NIL	NIL
Idustrial Properties(with residential	0.0462	0.0486
usage)		
Land Reform Properties	NIL	NIL
Mining Properties	0.0462	0.0486
Municipal Properties	NIL	NIL
Public Benefit Organisations	NIL	NIL
Public Service Infrastructure	0.0035	0.0037
Residential Properties	0.0132	0.0139
Schools (Private and State)	0.0523	0.0551
State Owned Properties	0.0523	0.0551
Vacant Land (Other than Residential)	0.01059	0.01115
Vacant Land Zoned Residential	0.0994	0.01047
Public Worship	NIL	NIL
Worship Residential	NIL	NIL

Full details of the Council resolution and rebates, reductions and exclusions specific to each category of owners of properties or owners of a specific category of properties as determined through criteria in the municipality's rates policy are available for inspection on the municipality's offices, website (www.dannhauser.gov.za) and all public libraries.

NAME: Mr Bonginkosi Wiseman Nkosi DESIGNATION: MUNICIPAL MANAGER

Dannhauser Local Municipality

Private Bag X 1011

Dannhauser

3080

Tel: 034 621 2666 Fax: 034 621 2342

Email: Municipalmanager@dannhauser.gov.za

MUNICIPAL NOTICE 90 OF 2019



MTUBATUBA LOCAL MUNICIPAL PROPERTY RATES B Y - LAW

Mtubatuba local Municipality, hereby, in terms of section 6 of the Local Government: Municipal Property

Rates Act, 2004 has by way of resolution adopted the Municipality's Property Rates By-Law set out hereunder.

MTUBATUBA MUNICIPALITY MUNICIPAL PROPERTY RATES BY-LAW(S) PREAMBLE

WHEREAS section 229(1) of the Constitution requires a Municipality to impose rates on property and surcharges on fees for the services provided by or on behalf of the Municipality.

AND WHEREAS section 13 of the municipality Systems Act read section 162 of the Constitution required a Municipality to promulgate Municipal By-Laws by publishing them in the gazette of Kwazulu Natal Province.

AND WHEREAS section 6 of the Local Government: Municipal Property Rates Act, 2004 requires a

Municipality to adopt By-Laws to give effect to the implementation of its property rates policy; the By-Laws may differentiate between the different categories of properties and different categories of owners of properties liable for the payment of rates:

This gazette is also available free online at www.gpwonline.co.za

NOW THEREFORE BE IT ENACTED by the Council of the Mtubatuba Municipality, as follows: **1. DEFINITIONS**

In this By-Law, any word or expression to which a meaning has been assigned in the Local Government: Municipal Property Rates Act, 2004 (Act No. 6 of 2004), shall bear the same meaning unless the context indicates otherwise.

- 'Municipality' means Mtubatuba Local Municipality
- 'Property Rates Act' means the Local Government: Municipality property Rates Act, 2004 (Act No6 of 2004)
- 'Rates Policy' means the policy on the levying of rates on rateable property of the Mtubatuba Local Municipality, contemplated in chapter 2 of the Municipal Property Rates Act. 2. OBJECTS

The object of this By-Law is to give effect to the implementation of the Rates Policy as contemplated in section 6 of the Municipality Property Rates Act.

3. ADOPTION AND IMPLEMENTATION OF RATES POLICY

- 3.1 The Municipality shall adopt and implement its Rates Policy consistent with the Municipality Property Rates Act on the levying of rates on rateable property within the jurisdiction of the Municipality; and
- 3.2 The Municipality shall not be entitled to levy rates other than in terms of its Rates Policy.

4. CONTENTS OF RATES POLICY

The Rates Policy shall, inter alia:

4.1 Apply to all rates levied by the Municipality pursuant to the adoption of its Annual Budget;

- 4.2 Comply with the requirement for:
- 4.2.1 The adoption and contents of a rates policy specified in section 3 of the Act;
- 4.2.2 The process of community participation specified in section 4 of the Act; and
- 4.2.3 The annual review of a rates Policy specified in section 5 of the Act.
- 4.3 Provide for principles, criteria and implementation measures that are consistent with the Municipality Property Rates Act for the levying of rates which the Council may adopt; and
- 4.4 Provide for enforcement mechanism that are consistent with the Municipal Property Rates Act and the Local Government: Municipal System Act, 2000 (Act No. 32 of 2000)

5. ENFORCEMENT OF THE RATES POLICY

The Municipality's Rates Policy shall be forced through the Credit Control and Debt Collection Policy and any further enforcement mechanisms stipulated in the Act the Municipality's Rates Policy.

6. SHORT TITLE AND COMMENCEMENT

This By-Law is called the Mtubatuba Local Municipality Property Rates By- Law, and takes effect 01 July 2019



MTUBATUBA LOCAL MUNICIPALITY

RESOLUTION ON LEVYING PROPERTY RATES IN TERMS OF SECTION 14 OF THE LOCAL GOVERNMENT: MUNICIPAL PROPERTY RATES ACT, 2004. (ACT NO. 6 of 2004). RESOLUTION LEVYING PROPERTY RATES FOR THE FINANCIAL YEAR 1 JULY 2019 TO 30 JUNE 2020

Notice is hereby given in terms of section 14(1) and (2) of the Local Government: Municipal Property

Rates Act, 2004; that the Council resolved by way of council resolution number MTMC **163/2019** to levy the rates on property reflected in the schedule below with effect from 1 July 2019. Category of property Cent amount in the Rand rate determined for the relevant property category **FINAL BUDGET 2019-2020 TARIFFS**

Catergory	Tariffs 2018/201	9	Increment	Tariffs 2019/2020
Agriculture	0.00207	5.0%	0.00010	0.00218
Business/Commercial	0.01447	5.0%	0.00072	0.01519
Government	0.01447	5.0%	0.00072	0.01519
Public Service Infrastructure	0.00207	5.0%	0.00010	0.00218
Vacant stand	0.00827	5.0%	0.00041	0.00868
Residential	0.00827	5.0%	0.00041	0.00868
Hospitality Industry	0.01447	5.0%	0.00072	0.01519
residential 2	0.00547	5.0%	0.00027	0.00574

Full details of the Council resolution and rebates, reductions and exclusions specific to each category of Owners of properties or owners of a specific category of properties as determined through criteria in the Municipality's rates policy are available for inspection at the municipality's offices and website (www.mtubatuba.org.za).

Mr. J A Mngomezulu Mtubatuba Local Municipality office, Tel: 035-5500069

Printed by and obtainable from the Government Printer, Bosman Street, Private Bag X85, Pretoria, 0001. Contact Centre Tel: 012-748 6200. eMail: info.egazette@gpw.gov.za Publications: Tel: (012) 748 6053, 748 6061, 748 6065