

KwaZulu-Natal Province KwaZulu-Natal Province Isifundazwe saKwaZulu-Natali

Provincial Gazette • Provinsiale Koerant • Igazethi Yesifundazwe

(Registered at the post office as a newspaper) • (As 'n nuusblad by die poskantoor geregistreer) (Irejistiwee njengephephandaba eposihhovisi)

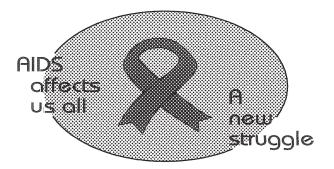
PIETERMARITZBURG

Vol. 13

15 AUGUST 2019 15 AUGUSTUS 2019 15 KUNCWABA 2019 No. 2110

Part 1 of 2

We all have the power to prevent AIDS



Prevention is the cure

AIDS HEWUNE

0800 012 322

DEPARTMENT OF HEALTH

N.B. The Government Printing Works will not be held responsible for the quality of "Hard Copies" or "Electronic Files" submitted for publication purposes





IMPORTANT NOTICE OF OFFICE RELOCATION

GOVERNMENT PRINTING WORKS PUBLICATIONS SECTION

Dear valued customer,

We would like to inform you that with effect from the 1st of November 2019, the Publications Section will be relocating to a new facility at the corner of **Sophie de Bruyn** and **Visagie Street**, **Pretoria**. The main telephone and facsimile numbers as well as the e-mail address for the Publications Section will remain unchanged.

Our New Address: 88 Visagie Street Pretoria 0001

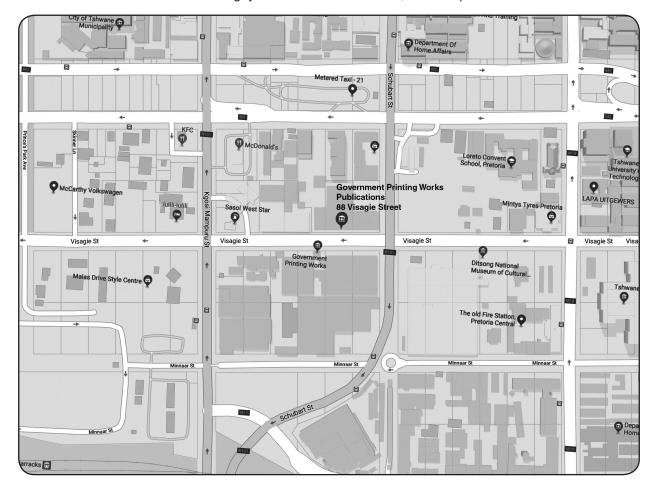
Should you encounter any difficulties in contacting us via our landlines during the relocation period, please contact:

Ms Maureen Toka

Assistant Director: Publications

Cell: 082 859 4910 Tel: 012 748-6066

We look forward to continue serving you at our new address, see map below for our new location.



IMPORTANT NOTICE:

THE GOVERNMENT PRINTING WORKS WILL NOT BE HELD RESPONSIBLE FOR ANY ERRORS THAT MIGHT OCCUR DUE TO THE SUBMISSION OF INCOMPLETE / INCORRECT / ILLEGIBLE COPY.

No future queries will be handled in connection with the above.

CONTENTS

		Gazette	Page
		No.	No.
	GENERAL NOTICES • ALGEMENE KENNISGEWINGS		
41	KwaZulu-Natal Gaming and Betting Act (8/2010), as amended: Approval of relocation of a business to other premises in terms of section 44 (1) of the Act	2110	12
41 42	KwaZulu-Natal Gaming and Betting Act (8/2010), soos gewysig: Goedkeuring van verhouding van 'n besigheid tot ander premies ingevolge artikel 44 (1) van die Wet	2110	14
31	Manor	2110 2110	18 19
	MUNICIPAL NOTICES • MUNISIPALE KENNISGEWINGS		
105	Local Government: Municipal Property Rates Act, 2004: Resolution for levying property rates for the financial year 1 July 2019 to 30 June 2020	2110	137

Closing times for ORDINARY WEEKLY 2010

The closing time is **15:00** sharp on the following days:

- > 24 December 2018, Thursday for the issue of Thursday 03 January 2019
- 03 January, Thursday for the issue of Thursday 10 January 2019
- ▶ 10 January, Thursday for the issue of Thursday 17 January 2019
- ➤ 17 January, Thursday for the issue of Thursday 24 January 2019
- 24 January, Thursday for the issue of Thursday 31 January 2019
- > 31 January, Thursday for the issue of Thursday 07 February 2019
- > 07 February, Thursday for the issue of Thursday 14 February 2019
- ➤ 14 February, Thursday for the issue of Thursday 21 February 2019
- ➤ 21 February, Thursday for the issue of Thursday 28 February 2019
- 28 February, Thursday for the issue of Thursday 07 March 2019
- ➤ 07 March, Thursday for the issue of Thursday 14 March 2019
- ➤ 14 March, Thursday for the issue of Thursday 21 March 2019
- 20 March, Wednesday for the issue of Thursday 28 March 2019
- 28 March, Tuesday for the issue of Thursday 04 April 2019
- 04 April, Thursday for the issue of Thursday 11 April 2019
- ➤ 11 April, Thursday for the issue of Thursday 18 April 2019
- ➤ 16 April, Tuesday for the issue of Thursday 25 April 2019
- > 24 April, Wednesday for the issue of Thursday 02 May 2019
- ➤ 02 May, Thursday for the issue of Thursday 09 May 2019
- > 09 May, Thursday for the issue of Thursday 16 May 2019
- ➤ 16 May, Thursday for the issue of Thursday 23 May 2019
- > 23 May, Thursday for the issue of Thursday 30 May 2019
- > 30 May, Thursday for the issue of Thursday 06 June 2019
- ➤ 06 June, Wednesday for the issue of Thursday 13 June 2019
- ➤ 12 June, Wednesday for the issue of Thursday 20 June 2019
- > 20 June, Thursday for the issue of Thursday 27 June 2019
- > 27 June, Thursday for the issue of Thursday 04 July 2019
- ➤ 04 July, Thursday for the issue of Thursday 11 July 2019
- ➤ 11 July, Thursday for the issue of Thursday 18 July 2019
- ➤ 18 July, Thursday for the issue of Thursday 25 July 2019
- ➤ 25 July, Thursday for the issue of Thursday 01 August 2019
- ➤ 01 August, Friday for the issue of Thursday 08 August 2019
- ➤ 07 August, Wednesday for the issue of Thursday 15 August 2019
- ➤ 15 August, Thursday for the issue of Thursday 22 August 2019
- > 22 August, Thursday for the issue of Thursday 29 August 2019
- ➤ 29 August, Thursday for the issue of Thursday 05 September 2019
- ➤ 05 September, Thursday for the issue of Thursday 12 September 2019
- ➤ 12 September, Thursday for the issue of Thursday 19 September 2019
- ➤ 18 September, Wednesday for the issue of Thursday 26 September 2019
- 26 September, Thursday for the issue of Thursday 03 October 2019
 03 October, Thursday for the issue of Thursday 10 October 2019
- ➤ 10 October, Thursday for the issue of Thursday 17 October 2019
- > 17 October, Thursday for the issue of Thursday 24 October 2019
- > 24 October, Thursday for the issue of Thursday 31 October 2019
- > 31 October, Thursday for the issue of Thursday 07 November 2019
- ➤ 07 November, Thursday for the issue of Thursday 14 November 2019
- ➤ 14 November, Thursday for the issue of Thursday 21 November 2019
- 21 November, Thursday for the issue of Thursday 28 November 2019
- ➤ 28 November, Thursday for the issue of Thursday 05 December 2019
- 05 December, Thursday for the issue of Thursday 12 December 2019
 11 December, Wednesday for the issue of Thursday 19 December 2019
- ➤ 18 December, Wednesday for the issue of Thursday 26 December 2019

LIST OF TARIFF RATES

FOR PUBLICATION OF NOTICES

COMMENCEMENT: 1 APRIL 2018

NATIONAL AND PROVINCIAL

Notice sizes for National, Provincial & Tender gazettes 1/4, 2/4, 3/4, 4/4 per page. Notices submitted will be charged at R1008.80 per full page, pro-rated based on the above categories.

Pricing for National, Provincial - Variable Priced Notices					
Notice Type	Page Space	New Price (R)			
Ordinary National, Provincial	1/4 - Quarter Page	252.20			
Ordinary National, Provincial	2/4 - Half Page	504.40			
Ordinary National, Provincial	3/4 - Three Quarter Page	756.60			
Ordinary National, Provincial	4/4 - Full Page	1008.80			

EXTRA-ORDINARY

All Extra-ordinary National and Provincial gazette notices are non-standard notices and attract a variable price based on the number of pages submitted.

The pricing structure for National and Provincial notices which are submitted as **Extra ordinary submissions** will be charged at R3026.32 per page.

The **Government Printing Works** (**GPW**) has established rules for submitting notices in line with its electronic notice processing system, which requires the use of electronic *Adobe* Forms. Please ensure that you adhere to these guidelines when completing and submitting your notice submission.

CLOSING TIMES FOR ACCEPTANCE OF NOTICES

- 1. The Government Gazette and Government Tender Bulletin are weekly publications that are published on Fridays and the closing time for the acceptance of notices is strictly applied according to the scheduled time for each gazette.
- 2. Please refer to the Submission Notice Deadline schedule in the table below. This schedule is also published online on the Government Printing works website www.gpwonline.co.za

All re-submissions will be subject to the standard cut-off times.

All notices received after the closing time will be rejected.

Government Gazette Type	Publication	Publication Date	Submission Deadline	Cancellations Deadline
	Frequency			
National Gazette	Weekly	Friday	Friday 15h00 for next Friday	Tuesday, 15h00 - 3 working days prior to publication
Regulation Gazette	Weekly	Friday	Friday 15h00 for next Friday	Tuesday, 15h00 - 3 working days prior to publication
Petrol Price Gazette	Monthly	Tuesday before 1st Wednesday of the month	One day before publication	1 working day prior to publication
Road Carrier Permits	Weekly	Friday	Thursday 15h00 for next Friday	3 working days prior to publication
Unclaimed Monies (Justice, Labour or Lawyers)	January / September 2 per year	Last Friday	One week before publication	3 working days prior to publication
Parliament (Acts, White Paper, Green Paper)	As required	Any day of the week	None	3 working days prior to publication
Manuals	Bi- Monthly	2nd and last Thursday of the month	One week before publication	3 working days prior to publication
State of Budget (National Treasury)	Monthly	30th or last Friday of the month	One week before publication	3 working days prior to publication
Extraordinary Gazettes	As required	Any day of the week	Before 10h00 on publication date	Before 10h00 on publication date
Legal Gazettes A, B and C	Weekly	Friday	One week before publication	Tuesday, 15h00 - 3 working days prior to publication
Tender Bulletin	Weekly	Friday	Friday 15h00 for next Friday	Tuesday, 15h00 - 3 working days prior to publication
Gauteng	Weekly	Wednesday	Two weeks before publication	3 days after submission deadline
Eastern Cape	Weekly	Monday	One week before publication	3 working days prior to publication
Northern Cape	Weekly	Monday	One week before publication	3 working days prior to publication
North West	Weekly	Tuesday	One week before publication	3 working days prior to publication
KwaZulu-Natal	Weekly	Thursday	One week before publication	3 working days prior to publication
Limpopo	Weekly	Friday	One week before publication	3 working days prior to publication
Mpumalanga	Weekly	Friday	One week before publication	3 working days prior to publication

Government Gazette Type	Publication Frequency	Publication Date	Submission Deadline	Cancellations Deadline
Gauteng Liquor License Gazette	Monthly	Wednesday before the First Friday of the month	Two weeks before publication	3 working days after submission deadline
Northern Cape Liquor License Gazette	Monthly	First Friday of the month	Two weeks before publication	3 working days after submission deadline
National Liquor License Gazette	Monthly	First Friday of the month	Two weeks before publication	3 working days after submission deadline
Mpumalanga Liquor License Gazette	Bi-Monthly	Second & Fourth Friday	One week before publication	3 working days prior to publication

EXTRAORDINARY GAZETTES

3. Extraordinary Gazettes can have only one publication date. If multiple publications of an Extraordinary Gazette are required, a separate Z95/Z95Prov Adobe Forms for each publication date must be submitted.

Notice Submission Process

- 4. Download the latest *Adobe* form, for the relevant notice to be placed, from the **Government Printing Works** website <u>www.gpwonline.co.za</u>.
- 5. The *Adobe* form needs to be completed electronically using *Adobe Acrobat / Acrobat Reader*. Only electronically completed *Adobe* forms will be accepted. No printed, handwritten and/or scanned *Adobe* forms will be accepted.
- 6. The completed electronic *Adobe* form has to be submitted via email to submit.egazette@gpw.gov.za. The form needs to be submitted in its original electronic *Adobe* format to enable the system to extract the completed information from the form for placement in the publication.
- 7. Every notice submitted **must** be accompanied by an official **GPW** quotation. This must be obtained from the *eGazette* Contact Centre.
- 8. Each notice submission should be sent as a single email. The email **must** contain **all documentation relating to a particular notice submission**.
 - 8.1. Each of the following documents must be attached to the email as a separate attachment:
 - 8.1.1. An electronically completed *Adobe* form, specific to the type of notice that is to be placed.
 - 8.1.1.1. For National *Government Gazette* or *Provincial Gazette* notices, the notices must be accompanied by an electronic Z95 or Z95Prov *Adobe* form
 - 8.1.1.2. The notice content (body copy) **MUST** be a separate attachment.
 - 8.1.2. A copy of the official **Government Printing Works** quotation you received for your notice. (Please see Quotation section below for further details)
 - 8.1.3. A valid and legible Proof of Payment / Purchase Order: **Government Printing Works** account customer must include a copy of their Purchase Order. **Non-Government Printing Works** account customer needs to submit the proof of payment for the notice
 - 8.1.4. Where separate notice content is applicable (Z95, Z95 Prov and TForm 3, it should **also** be attached as a separate attachment. (*Please see the Copy Section below, for the specifications*).
 - 8.1.5. Any additional notice information if applicable.

- 9. The electronic *Adobe* form will be taken as the primary source for the notice information to be published. Instructions that are on the email body or covering letter that contradicts the notice form content will not be considered. The information submitted on the electronic *Adobe* form will be published as-is.
- 10. To avoid duplicated publication of the same notice and double billing, Please submit your notice **ONLY ONCE.**
- 11. Notices brought to **GPW** by "walk-in" customers on electronic media can only be submitted in *Adobe* electronic form format. All "walk-in" customers with notices that are not on electronic *Adobe* forms will be routed to the Contact Centre where they will be assisted to complete the forms in the required format.
- 12. Should a customer submit a bulk submission of hard copy notices delivered by a messenger on behalf of any organisation e.g. newspaper publisher, the messenger will be referred back to the sender as the submission does not adhere to the submission rules.

QUOTATIONS

- 13. Quotations are valid until the next tariff change.
 - 13.1. Take note: GPW's annual tariff increase takes place on 1 April therefore any quotations issued, accepted and submitted for publication up to 31 March will keep the old tariff. For notices to be published from 1 April, a quotation must be obtained from GPW with the new tariffs. Where a tariff increase is implemented during the year, GPW endeavours to provide customers with 30 days' notice of such changes.
- 14. Each quotation has a unique number.
- 15. Form Content notices must be emailed to the *eGazette* Contact Centre for a quotation.
 - 15.1. The *Adobe* form supplied is uploaded by the Contact Centre Agent and the system automatically calculates the cost of your notice based on the layout/format of the content supplied.
 - 15.2. It is critical that these *Adobe* Forms are completed correctly and adhere to the guidelines as stipulated by **GPW**.

16. APPLICABLE ONLY TO GPW ACCOUNT HOLDERS:

- 16.1. GPW Account Customers must provide a valid GPW account number to obtain a quotation.
- 16.2. Accounts for GPW account customers must be active with sufficient credit to transact with GPW to submit notices.
 - 16.2.1. If you are unsure about or need to resolve the status of your account, please contact the **GPW** Finance Department prior to submitting your notices. (If the account status is not resolved prior to submission of your notice, the notice will be failed during the process).

17. APPLICABLE ONLY TO CASH CUSTOMERS:

- 17.1. Cash customers doing **bulk payments** must use a **single email address** in order to use the **same proof of payment** for submitting multiple notices.
- 18. The responsibility lies with you, the customer, to ensure that the payment made for your notice(s) to be published is sufficient to cover the cost of the notice(s).
- 19. Each quotation will be associated with one proof of payment / purchase order / cash receipt.
 - 19.1. This means that the quotation number can only be used once to make a payment.

COPY (SEPARATE NOTICE CONTENT DOCUMENT)

- 20. Where the copy is part of a separate attachment document for Z95, Z95Prov and TForm03
 - 20.1. Copy of notices must be supplied in a separate document and may not constitute part of any covering letter, purchase order, proof of payment or other attached documents.

The content document should contain only one notice. (You may include the different translations of the same notice in the same document).

20.2. The notice should be set on an A4 page, with margins and fonts set as follows:

Page size = A4 Portrait with page margins: Top = 40mm, LH/RH = 16mm, Bottom = 40mm; Use font size: Arial or Helvetica 10pt with 11pt line spacing;

Page size = A4 Landscape with page margins: Top = 16mm, LH/RH = 40mm, Bottom = 16mm; Use font size: Arial or Helvetica 10pt with 11pt line spacing;

CANCELLATIONS

- 21. Cancellation of notice submissions are accepted by GPW according to the deadlines stated in the table above in point 2. Non-compliance to these deadlines will result in your request being failed. Please pay special attention to the different deadlines for each gazette. Please note that any notices cancelled after the cancellation deadline will be published and charged at full cost.
- 22. Requests for cancellation must be sent by the original sender of the notice and must accompanied by the relevant notice reference number (N-) in the email body.

AMENDMENTS TO NOTICES

23. With effect from 01 October 2015, **GPW** will not longer accept amendments to notices. The cancellation process will need to be followed according to the deadline and a new notice submitted thereafter for the next available publication date.

REJECTIONS

- 24. All notices not meeting the submission rules will be rejected to the customer to be corrected and resubmitted. Assistance will be available through the Contact Centre should help be required when completing the forms. (012-748 6200 or email info.egazette@gpw.gov.za). Reasons for rejections include the following:
 - 24.1. Incorrectly completed forms and notices submitted in the wrong format, will be rejected.
 - 24.2. Any notice submissions not on the correct Adobe electronic form, will be rejected.
 - 24.3. Any notice submissions not accompanied by the proof of payment / purchase order will be rejected and the notice will not be processed.
 - 24.4. Any submissions or re-submissions that miss the submission cut-off times will be rejected to the customer. The Notice needs to be re-submitted with a new publication date.

APPROVAL OF NOTICES

- 25. Any notices other than legal notices are subject to the approval of the Government Printer, who may refuse acceptance or further publication of any notice.
- 26. No amendments will be accepted in respect to separate notice content that was sent with a Z95 or Z95Prov notice submissions. The copy of notice in layout format (previously known as proof-out) is only provided where requested, for Advertiser to see the notice in final Gazette layout. Should they find that the information submitted was incorrect, they should request for a notice cancellation and resubmit the corrected notice, subject to standard submission deadlines. The cancellation is also subject to the stages in the publishing process, i.e. If cancellation is received when production (printing process) has commenced, then the notice cannot be cancelled.

GOVERNMENT PRINTER INDEMNIFIED AGAINST LIABILITY

- 27. The Government Printer will assume no liability in respect of—
 - 27.1. any delay in the publication of a notice or publication of such notice on any date other than that stipulated by the advertiser;
 - 27.2. erroneous classification of a notice, or the placement of such notice in any section or under any heading other than the section or heading stipulated by the advertiser;
 - 27.3. any editing, revision, omission, typographical errors or errors resulting from faint or indistinct copy.

LIABILITY OF ADVERTISER

28. Advertisers will be held liable for any compensation and costs arising from any action which may be instituted against the Government Printer in consequence of the publication of any notice.

CUSTOMER INQUIRIES

Many of our customers request immediate feedback/confirmation of notice placement in the gazette from our Contact Centre once they have submitted their notice – While **GPW** deems it one of their highest priorities and responsibilities to provide customers with this requested feedback and the best service at all times, we are only able to do so once we have started processing your notice submission.

GPW has a 2-working day turnaround time for processing notices received according to the business rules and deadline submissions.

Please keep this in mind when making inquiries about your notice submission at the Contact Centre.

- 29. Requests for information, quotations and inquiries must be sent to the Contact Centre ONLY.
- Requests for Quotations (RFQs) should be received by the Contact Centre at least 2 working days before the submission deadline for that specific publication.

PAYMENT OF COST

- 31. The Request for Quotation for placement of the notice should be sent to the Gazette Contact Centre as indicated above, prior to submission of notice for advertising.
- 32. Payment should then be made, or Purchase Order prepared based on the received quotation, prior to the submission of the notice for advertising as these documents i.e. proof of payment or Purchase order will be required as part of the notice submission, as indicated earlier.
- 33. Every proof of payment must have a valid **GPW** quotation number as a reference on the proof of payment document.
- 34. Where there is any doubt about the cost of publication of a notice, and in the case of copy, an enquiry, accompanied by the relevant copy, should be addressed to the Gazette Contact Centre, **Government Printing Works**, Private Bag X85, Pretoria, 0001 email: info.egazette@gpw.gov.za before publication.
- 35. Overpayment resulting from miscalculation on the part of the advertiser of the cost of publication of a notice will not be refunded, unless the advertiser furnishes adequate reasons why such miscalculation occurred. In the event of underpayments, the difference will be recovered from the advertiser, and future notice(s) will not be published until such time as the full cost of such publication has been duly paid in cash or electronic funds transfer into the **Government Printing Works** banking account.
- 36. In the event of a notice being cancelled, a refund will be made only if no cost regarding the placing of the notice has been incurred by the **Government Printing Works**.
- 37. The **Government Printing Works** reserves the right to levy an additional charge in cases where notices, the cost of which has been calculated in accordance with the List of Fixed Tariff Rates, are subsequently found to be excessively lengthy or to contain overmuch or complicated tabulation.

Proof of publication

- 38. Copies of any of the *Government Gazette* or *Provincial Gazette* can be downloaded from the **Government Printing Works** website www.gpwonline.co.za free of charge, should a proof of publication be required.
- 39. Printed copies may be ordered from the Publications department at the ruling price. The **Government Printing Works** will assume no liability for any failure to post or for any delay in despatching of such *Government Gazette*(s)

GOVERNMENT PRINTING WORKS CONTACT INFORMATION

Physical Address:Postal Address:GPW Banking Details:Government Printing WorksPrivate Bag X85Bank: ABSA Bosman Street149 Bosman StreetPretoriaAccount No.: 405 7114 016Pretoria0001Branch Code: 632-005

For Gazette and Notice submissions: Gazette Submissions: E-mail: submit.egazette@gpw.gov.za
For queries and quotations, contact: Gazette Contact Centre: E-mail: info.egazette@gpw.gov.za

Tel: 012-748 6200

Contact person for subscribers: Mrs M. Toka: E-mail: subscriptions@gpw.gov.za

Tel: 012-748-6066 / 6060 / 6058

Fax: 012-323-9574

GENERAL NOTICES • ALGEMENE KENNISGEWINGS

NOTICE 41 OF 2019



NOTICE OF AN APPLICATION RECEIVED

1. APPROVAL OF RELOCATION OF A BUSINESS TO OTHER PREMISES IN TERMS OF SECTION 44 (1) OF THE KWAZULU-NATAL GAMING AND BETTING ACT NO. 08 OF 2010, AS AMENDED

In terms of sections 4(1) (b) and 4(3), read with section 4(4) of the Promotion of Administrative Justice Act, 2000 (Act No.3 of 2000) as amended, notice is hereby given of an application received in terms of Sections 44 (1) and 120 (1) of the KwaZulu-Natal Gaming and Betting Act, 2010 (Act No.8 of 2010), as amended, for the relocation of the below mentioned betting business, the full particulars of the applicant is set out in the table below:

APPLICANT	TYPE OF LICENCE	CURRENT LOCATION OF PREMISES	PROPOSED LOCATION OF PREMISES
D Singh / Y Singh t/a Dhuram Sing Racing	Bookmaker	135 Chatsworth Main Road, Umhlatuzana Township,Chatsworth Durban	Shop 25, 25c & 26 Philani Mall, 179 Echwebeni Avenue, Umlazi "Y", Durban

2. Public inspection of application

The above mentioned application will, subject to any ruling by the Board to the contrary in accordance with the provisions of section 34 of the KwaZulu-Natal Gaming and Betting Act, 2010 (Act No. 08 of 2010) as amended, read with Regulation 14, be open for public inspection at the offices of the Board at the addresses mentioned below for the period from **15 August 2019 to 25 September 2019**.

KwaZulu-Natal Gaming & Betting Board 1 George MacFarlane Drive Redlands Estate, Wembley Pietermaritzburg 3201

Or

KwaZulu-Natal Gaming & Betting Board 22 Dorothy Nyembe Road 18th Floor Marine Building Durban 4000

3. Invitation to Lodge Representations

Interested persons are hereby invited to lodge any representations in respect of any of the applications by **no** later than **16:00** on **25 September 2019.** Representations should be in writing and must contain at least the following information:

- (a) The name of the applicant to whom the representations relate
- (b) The ground(s) on which representations are made.
- (c) The name, address and telephone number of the person submitting the representations.
- (d) An indication as to whether or not the person making the representations wishes to make oral representations when the Board hears the application.

Any representations that do not contain all of the information referred to in paragraph 3 above, will be deemed not to have been lodged with the Board and will not be considered by the Board.

Representations should be addressed to: The Chief Executive Officer KwaZulu-Natal Gaming and Betting Board Private Bag X9102 PIETERMARITZBURG 3200

Or faxed to: (033) 3427853

KENNISGEWING 41 VAN 2019



KENNISGEWING VAN AANSOEKE ONTVANG

GOEDKEURING VAN VERHOUDING VAN 'N BESIGHEID TOT ANDER PREMIES INGEVOLGE ARTIKEL 44 (1) VAN DIE KWAZULU-NATAL GAMING AND BETTING ACT NO. 08 VAN 2010, SOOS GEWYSIG

Ingevolge artikel 4 (1) (b) en 4 (3), saamgelees met artikel 4 (4) van die Wet op die Bevordering van Administratiewe Geregtigheid, 2000 (Wet No.3 van 2000) kennisgewing word hiermee gegee van die aansoek ontvang ingevolge artikels 44 (1) en 120 (1) van die KwaZulu-Natal Gokkie en Weddery Wet, 2010 (Wet nr 8 van 2010), vir die hervestiging van die onderstaande primêre weddery besigheid, die volledige besonderhede van die aansoeker word uiteengesit in die tabel hieronder:

AANSOEKER	DIE SOORT VAN LISENSIE	HUIDIGE ADRES	VOORGESTELDE ADRES
D Singh / Y Singh t/a Dhuram Sing Racing	Bookmaker	135 Chatsworth Main Road, Umhlatuzana Township,Chatsworth Durban	Shop 25, 25c & 26 Philani Mall, 179 Echwebeni Avenue, Umlazi "Y", Durban

2. Openbare inspeksie van aansoeke

Die aansoek lê, behoudens enige teenstrydige reëling deur die raad in ooreenstemming met die bepalings van artikel 34 van die KwaZulu-Natal Dobbelary en Weddery Wet, 2010 (Wet No. 08 van 2010) soos gewysig, gelees met Regulasie 14, vir openbare inspeksie ter insae by die kantoor van die Raad by die ondergemelde adres vir die tydperk van **15 Augustus 2019 tot 25 September 2019.**

KwaZulu-Natal Dobbelary en Weddery Raad 1 George MacFarlane Drive Redlands Estate Wembley Pietermaritzburg 3200

Of

KwaZulu-Natal Dobbelary en Weddery Raad 22 Dorothy Nyembe Street 18th Floor, Marine Building Durban 4300

3. Uitnodiging om vertoë te rig

Belanghebbende persone word hierby uitgenooi om enige vertoë ten opsigte van die aansoeker te rig teen nie later as 16:00 op 25 September 2019. Vertoë moet skriftelik geskied en moet minstens die volgende inligting bevat:

- (a) Die name van die aansoeker waarop die vertoë betrekking het;
- (b) Die grond(e) waarop die vertoë berus;
- (c) Die naam, adres en telefoonnommer van die persoon wat die vertoë rig en
- (d) 'n Aanduiding of die persoon wat die vertoë rig ook mondelikse vertoë wil rig, aldan nie, wanneer die raad die aansoek aanhoor.

Enige vertoë wat nie al die besonderhede bevat wat in paragraaf 3 vermeld word nie, sal geag word nie by die raad ingedien te wees nie en sal nie deur die raad oorweeg word nie.

Vertoë moet gerig word aan: Die Hoof- Uitvoerende Beampte KwaZulu-Natal Dobbelary en Weddery Raad Private sak 9102 Pietermaritzburg 3200

Of per faks gestuur word na: (033) 342-7853



ISAZISO NGOKWESICELO ESAMUKELIWE

1. UKUSHINTSHWA KWENDAWO YOKUSEBENZELA

Ngokwesigaba 4(1)(b) no 4(3), sifundwa nesigaba 4(4) ngaphansi koMthetho oKhuthaza Ukwaziswa koMphakathi (uMthetho No. 3 ka 2000), nangokwe sigaba 44(1) kanye nesigaba 120(1) ngaphansi koMthetho wezokuGembula waKwaZulu-Natali, (uMthetho No. 08 ka 2010), kunye nezichibiyelo zawo, ngalokhu lapha kunikezwa isaziso ngesicelo sokushintshwa kwendawo yokugembula. Ngenzansi igama lenkampani efake isicelo kanye nekheli layo:

	UMFAKISICELO	UHLOBO LWE LAYISENSI	INDAWO YOKUSEBENZELA YAMANJE	INDAWO OKUZOTHUTHELWA
1.	D Singh / Y Singh t/a Dhuram Sing Racing	Bookmaker	135 Chatsworth Main Road, Umhlatuzana Township,Chatsworth Durban	Shop 25, 25c & 26 Philani Mall, 179 Echwebeni Avenue, Umlazi "Y", Durban

2. Ukuhlolwa kwesicelo ngumphakathi

Lesi sicelo esibalulwe ngenhla, kuye ngokuhambisana nanoma yisiphi isinqumo seBhodi esiphikisayo ngokwezinhlinzeko zesigaba 34 soMthetho wezokuGembula waKwaZulu-Natali ka2010 (uMthetho No. 08 ka 2010) kunye nezichibiyelo zawo, ufundwe kanye Nomthethonqubo 14, isicelo sizokwazi ukubonwa ngumphakathi emahhovisi eBhodi kuleli kheli elibhalwe ngezansi esikhathini esisukela kumhlaka 15 **kuNcwaba 2019 kuyakumhlaka 25 kuMandulo 2019.**

iBhodi YokuGembula NokuBheja YaKwa-Zulu Natal 1 George MacFarlane Drive Redlands Estate Wembley ePietermaritzburg 3201

Noma ku

iBhodi YokuGembula NokuBheja YaKwa-Zulu Natal Ku 22 Dorothy Nyembe Street Esitezini 18 Esakhiweni iMarine eThekwini 4000

3. Isimemo sokwenza izethulo

Abantu abanentshisekelo bayamenywa ukuba benze izethulo kungakadluli **25 kuMandulo 2019** ngaphambi **kwehora lesine ntambama**. Izethulo kufanele zibhalwe futhi zibe nalemininingwane elandelayo:

- (a) Igama lomfakisicelo izethulo eziqondene naye;
- (b) Izizathu izethulo ezenziwa ngaphansi kwazo;
- (c) Igama, ikheli kanye nenombolo yocingo yomuntu oletha izethulo; kanye;
- (d) Nokubalula ukuthi umuntu owenza izethulo ufisa ukwenza izethulo ngomlomo uma iBhodi isilalela isicelo.

Noma iziphi izethulo ezingaluqukethe lonke lolu lwazi olubalulwe endimeni 3 ngenhla zizothathwa ngokuthi azikaze zethulwe kwiBhodi futhi iBhodi angeke izicubungule.

Izethulo kufanele zithunyelwe ku:

The Chief Executive Officer KwaZulu-Natal Gaming and Betting Board Private Bag X9102 PIETERMARITZBURG 3200

Noma zithunyelwe ngesikhahlamezi kule nombolo: (033) 3427853

NOTICE 42 OF 2019

KWAZULU-NATAL DEPARTMENT OF PUBLIC WORKS

Honourable MEC: Human Settlement and Public Works

KWAZULU-NATAL LAND ADMINISTRATION AND IMMOVABLE ASSET MANAGEMENT ACT NO. 02 OF 2014 NOTICE IN TERMS OF SECTION 5 (2) (3) OF THE KWAZULU-NATAL LAND ADMINISTRATION ACT, (ACT NO. 2 OF 2014)

In terms of Section 5 (2) (3) of the KZN Land Administration and Immovable Asset Management Act, ent and ting the

Nkonyeni Date	
: Ms. D. Fihlela	
itzburg Fax. No.: 031 203 2115	
g X 9041 Tel. No.: 031 203 2251 itzburg Fax. No.: 031 203 2115	
e Alfred Street Enquiries person: Mr. G.L. Ngcobo	
olic Works KZN	
etails	
epresentations in regard to the said letting can be made, within thirty (30) day n of this notice to:-	ys of the
	6.1
e rights over the property: None	
approximately 3000m ² is developed with one rindustrial type structure with a small B-grade of section, two stores & 10 carports	major
nents: The property in extent of 4,88 m ² with lettable	of
se of the property: Building	
oning: Residential	
al District: eThekwini	
T22629/1983	
3000m ²	
Address: Corner Blinkbonnie and Carlow Roads	
Mayville Complex	
Description: ERF 1683 of Cato Manor	
of 2014, I Ms. N. P. Nkonyeni, Member of the Executive Council for Human Sorks of the KwaZulu-Natal Provincial Government hereby give notice that I into ntioned State Property by way of public bid.	ettlemer
•	r Human S



GAZETTE LGKZNG17-2019-JUL

1)	Application Number: APP0049542	2)	Gazette Number: LGKZNG17-2019-JUL		
3)	Applicant: BJ MDAKANE ID NO. 6210205716086 Association: ESTCOURT DISTRICT TAXI ASSOCIATION	4)	Applicant Address: P O BOX 1466 ESTCOURT KWAZULU- NATAL		
5)	Existing Licence Holder: NOT APPLICABLE ID NO. NOT APPLICABLE	6)	3310 Existing Licence Holder Address: NOT APPLICABLE		
7)	Type of application: ADD AUTHORISATIONS/ROUTES	8)	Operating Licence Number: LGKZN0303000046		
9)	Vehicle Type: MINIBUS	10)	1 X 15 (SEATED) + 0 (STANDING)		
11)	Region: UTHUKELA				
12.1	2202EN2202EN00050206 - PHAPHAKHULU TO ESCOURT FROM APPROVED TAXI RANK IN PHAPHAKHULU, INTO SAGITTARIUS AVENUE, PHAPHAKHULU INTO 174, WEENEN ROAD AND LEFT TO ESIGODLWENI, LOADING AND OFFLOADING AND TURN RIGHT INTO 774, INTO R103, INTO LORNE STREET, INTO HARDING STREET AND TURN RIGHT INTO ALEXANDRA STREET INTO THE TAXI RANK, OFFLOADING, LOADING AND RETURN ALONG THE FORWARD ROUTE IN REVERSE.				
12.2	2202EN2202EN00050184 - ESIGODLWENI TO ESTCOURT FROM APPROVED TAXI RANK IN ESIGODLWENI, INTO RI7, INTO AND ALONG R103, INTO LORNE STREET, INTO HARDING STREET, INTO ALEXANDRA STREET, INTO ALEXANDRA TAXI RANK AND RETURN ALONG FORWARD ROUTE IN REVERSE.				



LGKZNG17-2019-JUL

1)	Application Number: APP0096787	2)	Gazette Number: LGKZNG17-2019-JUL	
3)	Applicant: CS GUMEDE ID NO. 8001195347083	4)	Applicant Address: PO BOX 328	
	Association: GINGINDLOVU TAXI ASSOCIATION		GINGINDLOVU	
			3800	
5)	Existing Licence Holder: NOT APPLICABLE	6)	Existing Licence Holder Address:	
	ID NO. NOT APPLICABLE		NOT APPLICABLE	
	Time of amplication, NEW ODED ATING LIGENICE		Oncreting License Number NOTAVALLADI F	
7)	Type of application: NEW OPERATING LICENCE Vehicle Type: MINIBUS	8) 10)	Operating Licence Number: NOTAVAILABLE 1 X 15 (SEATED) + 0 (STANDING)	
9) 11)	Region: UTHUNGULU	10)	1 X 13 (SEATED) 1 0 (STAINDING)	
12.1	21005H21004R10048957 - GINGINDLOVU TO DURBAN			
	FROM GINGINDLOVU TAXI RANK, TAKE RIGHT TO RI02 PROCEED UNTIL SIE	IVA MA	TAKE MA1 GATEWAY TURNUEET REACH M25 INANDA R102 NORTH	
	COAST, N3 DURBAN, TURN LEFT REACH DURBAN CITY TAKE M4 REACH TAI STREET, TURN LEFT, TAKE RIO2, TURN RIGHT TO FIRST AVENUE, LOAD, TA LEOPOLD STREET, TURN RIGHT WARWICK AVEUNUE, BEREA MARKET, PRO	KE LEFT, KE RIGH	ALBERT STREET, PROCEED REACH RIO2 MNGENI ROAD, KOLLING T ARGLE ROAD, READ ROAD, M7, M4 NORTH COAST BEACHES N3,	
12.2	21005H21005H00048958 - GINGINDLOVU TO ESHOWE			
	FROM GINGINDLOVU TAXI RANK, TAKE LEFT R102, PROCEED TO R66 TAKE ESHOWE RAILWAY LINE AND TAKE LEFT REACH THE MAIN ROAD TO THE T ROUTE.			
12.3	21005H2100JU10048956 - GINGINDLOVU TO STANGER			
	FROM GINGINDLOVU TAXI RANK R102, TAKE RIGHT OFF RAMP PROCEED T TUGELA RIVER, TAKE GREYTOWN ROAD R74, TAKE RIGHT, REACH KING SH THE PASSENGERS DIRECT AND RETURN ALONG THE SAME ROUTE.			
12.4	21005H2206XI00048967 - GINGINDLOVU TO SALVESHE			
	FROM GINGINDLOVU TAXI RANK TURN RIGHT TO R102 PROCEED TURN RIGHT PROCEED TO AMATIKULU SUBURBS REACH THE CROSSING TURN RIGHT TO D134 TO SALVESHE OFF LOAD AND LOAD THE PASSENGERS DIRECT AND RETURN ALONG THE SAME ROUTE.			
12.5	21005H2206XI00048968 - GINGINDLOVU TO EMHLUBULWENI			
	FROM GINGINDLOVU TAXI RANK TURN RIGHT R102 PROCEED TO AMATIKUI STOP TURN LEFT REACH 0719 PROCEED REACH A2539 TO EMHLUBULWEN ROUTE.			
12.6	21005H22071T00048969 - GINGINDLOVU TO DOKODWENI NQUTSHININGULU	ILE MBIZ	IBELWE	
	FROM GINGINDLOVU TAXI RANK MAIN STREET TURN LEFT TO R102 REACH THE STOP STREET TURN RIGHT ROAD R66 PROCEED TO DOKODWENI TOLL PLAZA OFF LOAD AND LOAD PASSENGERS DIRECT AND RETURN ALONG THE SAME ROUTE.			
12.7	2206WA2100CQ00048955 - GINGINDLOVU TO MANDINI			
	FROM GINGINDLOVU TAXI RANK TAKE RIGHT REACH RI02 PROCEED PASS PROCEED TURN RIGHT TO GCALEKA, PROCEED TAKE RIGHT UNTIL YOU RIPASSENGERS DIRECT AND RETURN ALONG THE SAME ROUTE.			
12.8	2206YH2206Y410048959 - GINGINDLOVU TAXI RANK TO MTUNZINI			
		FROM GINGINDLOVU TAXI RANK, TAKE LEFT R102, TAKE LEFT R66, REACH T JUNCTION, TURN RIGHT R102, TURN RIGHT REACH MTUNZINI TAXI RANK OFF LOAD AND LOAD THE PASSENGERS DIRECT AND RETURN ALONG THE SAME ROUTE.		
12.9	22071T21005B10048960 - GINGINDLOVU TO EMPANGENI			
	FROM GINGINDLOVU TAXI RANK, R102 TAKE LEFT R66, REACH T JUNCTION TAKE R102, TAKE RIGHT REACH EMPANGENI TAXI RANK OFF LOAD AND LO			
12.10	22071T21005H00048963 - GINGINDLOVU TO ESHOWE HOSPITAL			
	FROM GINGINDLOVU TAXI RANK, TAKE R102 TURN LEFT R66, PROCEED STE ROAD, TURN LEFT REACH ESHOWE HOSPITAL OFF LOAD AND LOAD PASSE			
12.11	22071T2206Y410048962 - GINGINDLOVU TO MELMOTH			
	FROM GINGINDLOVU TAXI RANK, TAKE LEFT RI02 AND TAKE LEFT R66, GO			
	STREET, TAKE RIGHT TO VICTORIA STREET, GO STRAIGHT, REACH MELON RETURN ALONG THE SAME ROUTE.	1OTH TA	XI RANK OFF LOAD AND LOAD THE PASSENGERS DIRECT AND	
12.12	22071T22071T00048964 - GINGINDLOVU TO EMABHOKWENI			
	FROM GINGINDLOVU TAXI RANK, TAKE LEFT TO R102, PROCEED TO STOP S INTO D1656, PROCEED TO EMABHOKWENI OFF LOAD AND LOAD THE PASS			
12.13	22071T22071T00048965 - GINGINDLOVU TO ENHLANGENYUKE			
	FROM GINGINDLOVU TAXI RANK, TURN LEFT INTO R102, REACH STOP STRI PROCEED PASS INYEZANE RIVER MASUNDWINI PROCEED TURN LEFT TO F ENHLANGENYUKE OFFLOAD, AND LOAD THE PASSENGERS DIRECT AND RI	240 PRC	OCEED REACH D1553 PROCEED UNTIL YOU REACH D1552 TO	
12.14	22071T22072Z00048966 - GINGINDLOVU TO OBANJENI			
	FROM GINGINDLOVU TAXI RANK TURN LEFT TO R102 PROCEED REACH STO R102 PROCEED PASS INYEZANE RIVER PASS AMASUNDWINI PROCEED AND LOAD THE PASSENGERS DIRECT AND RETURN ALONG THE SAME ROL	REACH		



LGKZNG17-2019-JUL

1)	Application Number: APP0096792	2)	Gazette Number: LGKZNG17-2019-JUL		
3)	Applicant: G NGEMA	4)	Applicant Address:		
,	ID NO. 6410205262087 Association: GINGINDLOVU TAXI ASSOCIATION	٠,	P.O. BOX 37554 ESIKHAWINI		
			3880		
5)	Existing Licence Holder: NOT APPLICABLE ID NO. NOT APPLICABLE	6)	Existing Licence Holder Address: NOT APPLICABLE		
7)	Type of application: NEW OPERATING LICENCE	8)	Operating Licence Number: NOTAVAILABLE		
9)	Vehicle Type: MINIBUS	10)	1 X 15 (SEATED) + 0 (STANDING)		
11)	Region: UTHUNGULU				
12.1	21005H21004R10048957 - GINGINDLOVU TO DURBAN				
	FROM GINGINDLOVU TAXI RANK, TAKE RIGHT TO RIO2 PROCEED UNTIL SIBI COAST, N3 DURBAN, TURN LEFT REACH DURBAN CITY TAKE M4 REACH TAK STREET, TURN LEFT, TAKE RIO2, TURN RIGHT TO FIRST AVENUE, LOAD, TAK LEOPOLD STREET, TURN RIGHT WARWICK AVEUNUE, BEREA MARKET, PRO	E LEFT, Œ RIGH	ALBERT STREET, PROCEED REACH 1902 MNGENI ROAD, KOLLING FARGLE ROAD, READ ROAD, M7, M4 NORTH COAST BEACHES N3,		
12.2	21005H21005H00048958 - GINGINDLOVU TO ESHOWE				
	FROM GINGINDLOVU TAXI RANK, TAKE LEFT R102, PROCEED TO R66 TAKE KESHOWE RAILWAY LINE AND TAKE LEFT REACH THE MAIN ROAD TO THE TAROUTE.				
12.3	21005H2100JU10048956 - GINGINDLOVU TO STANGER				
	FROM GINGINDLOVU TAXI RANK R102, TAKE RIGHT OFF RAMP PROCEED TL TUGELA RIVER, TAKE GREYTOWN ROAD R74, TAKE RIGHT, REACH KING SH THE PASSENGERS DIRECT AND RETURN ALONG THE SAME ROUTE.				
12.4	21005H2206XI00048967 - GINGINDLOVU TO SALVESHE				
	FROM GINGINDLOVU TAXI RANK TURN RIGHT TO R102 PROCEED TURN RIGHT TO D134 TO SALVESHE OFF LOAD AND LOAD THE PASSENGERS DIRE	HT PROC	EED TO AMATIKULU SUBURBS REACH THE CROSSING TURN RETURN ALONG THE SAME ROUTE.		
12.5	21005H2206XI00048968 - GINGINDLOVU TO EMHLUBULWENI				
	FROM GINGINDLOVU TAXI RANK TURN RIGHT R102 PROCEED TO AMATIKUL STOP TURN LEFT REACH 0719 PROCEED REACH A2539 TO EMHLUBULWENI ROUTE.				
12.6	21005H22071T00048969 - GINGINDLOVU TO DOKODWENI NQUTSHININGULUI	E MBIZI	BELWE		
	FROM GINGINDLOVU TAXI RANK MAIN STREET TURN LEFT TO R102 REACH TOLL PLAZA OFF LOAD AND LOAD PASSENGERS DIRECT AND RETURN ALO				
12.7	2206WA2100CQ00048955 - GINGINDLOVU TO MANDINI				
	FROM GINGINDLOVU TAXI RANK TAKE RIGHT REACH R102 PROCEED PASS A PROCEED TURN RIGHT TO GCALEKA, PROCEED TAKE RIGHT UNTIL YOU RE PASSENGERS DIRECT AND RETURN ALONG THE SAME ROUTE.				
12.8	2206YH2206Y410048959 - GINGINDLOVU TAXI RANK TO MTUNZINI				
	FROM GINGINDLOVU TAXI RANK, TAKE LEFT R102, TAKE LEFT R66, REACH T JUNCTION, TURN RIGHT R102, TURN RIGHT REACH MTUNZINI TAXI RANK OFF LOAD AND LOAD THE PASSENGERS DIRECT AND RETURN ALONG THE SAME ROUTE.				
12.9	22071T21005B10048960 - GINGINDLOVU TO EMPANGENI				
	FROM GINGINDLOVU TAXI RANK, R102 TAKE LEFT R66, REACH T JUNCTION, TAKE R102, TAKE RIGHT REACH EMPANGENI TAXI RANK OFF LOAD AND LOA				
12.10	22071T21005H00048963 - GINGINDLOVU TO ESHOWE HOSPITAL				
	FROM GINGINDLOVU TAXI RANK, TAKE R102 TURN LEFT R66, PROCEED STRAIGHT AND TAKE KANGELLA STREET BUSINESS CENTRE, OSBORNE ROAD, TURN LEFT REACH ESHOWE HOSPITAL OFF LOAD AND LOAD PASSENGERS DIRECT AND RETURN.				
12.11	22071T2206Y410048962 - GINGINDLOVU TO MELMOTH				
	FROM GINGINDLOVU TAXI RANK, TAKE LEFT R102 AND TAKE LEFT R86, GO STRAIGHT AND REACH THE RIGHT, TURN REINHOLD STREET, PIET RETIEF STREET, TAKE RIGHT TO VICTORIA STREET, GO STRAIGHT, REACH MELOMOTH TAXI RANK OFF LOAD AND LOAD THE PASSENGERS DIRECT AND RETURN ALONG THE SAME ROUTE.				
12.12	22071T22071T00048964 - GINGINDLOVU TO EMABHOKWENI				
	FROM GINGINDLOVU TAXI RANK, TAKE LEFT TO RI02, PROCEED TO STOP STREET, TAKE LEFT TO RI6 PROCEED REACH INCINYANE, TURN RIGHT INTO D1656, PROCEED TO EMABHOKWENI OFF LOAD AND LOAD THE PASSENGERS DIRECT AND RETURN ALONG THE SAME ROUTE.				
12.13	22071T22071T00048965 - GINGINDLOVU TO ENHLANGENYUKE				
	FROM GINGINDLOVU TAXI RANK, TURN LEFT INTO R102, REACH STOP STREET, TURN LEFT TO R66, REACH T-JUNCTION TURN RIGHT TO R102 PROCEED PASS INYEZANE RIVER MASUNDWINI PROCEED TURN LEFT TO P240 PROCEED REACH D1553 PROCEED UNTIL YOU REACH D1552 TO ENHLANGENYUKE OFFLOAD, AND LOAD THE PASSENGERS DIRECT AND RETURN ALONG THE SAME ROUTE.				
12.14	22071T22072Z00048966 - GINGINDLOVU TO OBANJENI				
	FROM GINGINDLOVU TAXI RANK TURN LEFT TO R102 PROCEED REACH STOP STREET, TURN LEFT TO R66 PROCEED REACH T JUNCTION TURN RIGHT TO R102 PROCEED PASS INYEZANE RIVER PASS AMASUNDWINI PROCEED REACH P240 PROCEED TURN LEFT REACH D1659 TO OBANJENI OFFLOAD AND LOAD THE PASSENGERS DIRECT AND RETURN ALONG THE SAME ROUTE.				



LGKZNG17-2019-JUL

1)	Application Number: APP0101664	2)	Gazette Number: LGKZNG17-2019-JUL		
3)	Applicant: MC SOKHELA ID NO. 6304140909086 Association: NHLABANE TAXI ASSOCIATION	4)	Applicant Address: P O BOX 6061 RICHARDSBAY 3900		
5)	Existing Licence Holder: NOT APPLICABLE ID NO. NOT APPLICABLE	6)	Existing Licence Holder Address: NOT APPLICABLE		
7)	Type of application: NEW OPERATING LICENCE	8)	Operating Licence Number: LGKZN0703000753		
9)	Vehicle Type: MINIBUS	10)	1 X 13 (SEATED) + 0 (STANDING)		
11)	Region: UTHUNGULU				
12.1	2209Q922074410052128 - NHLABANE TO MTUBATUBA				
	FROM SOKHULU TAXI RANK INTO ZM 350, TURN RIGHT TO N2 - R102	TO MTUBATUB	A TAXI RANK DIRECT AND RETURN.		
12.2	2209Q92207UV10052129 - NHLABANE TO KWAMBONAMBI FROM SOKHULU TAXI RANK INTO ZM 350, CONTINUE WITH ZM 350 AND CROSS N2 R102 TO KWA-MBONAMBI TAXI RANK, DIRECT AND RETURN.				
12.3	2209Q92207W300052130 - NHLABANE TO RICHARDS BAY FROM SOKHULU TAXI RANK INTO ZM350, TURN LEFT TO P515, CONTINUE WITH P515, JOIN WITH D1559, TURN RIGHT INTO RBM ROAD, CONTINUE WITH P515, VIA MEERENSEE, DROP PASSENGERS ONLY, ANGLERS ROD, RIGHT TO JOHN ROSS PARKWAY 84 TO CBD TAXI RANK, RICHARDSBAY, DIRECT AND RETURN.				
12.4	2209Q92207XJ00052131 - NHLABANE TO EMPANGENI FROM SOKHULU TAXI RANK INTO ZM350, LEFT TO P515, RIGHT TO RBM ROAD, VIA MEERENSEE, DROP PASSENGERS ONLY, ANGLERS ROD, CONTINUE WITH R34 TO EMPANGENI, A-RANK, DIRECT AND RETURN.				



LGKZNG17-2019-JUL

1)	Application Number: APP0102882	2)	Gazette Number: LGKZNG17-2019-JUL			
3)	Applicant: GC SIBIYA ID NO. 6809215310085	4)	Applicant Address:			
	Association: BABANANGO TAXI ASSOCIATION		P O BOX 104 BABANANGO			
			3850			
5)	Existing Licence Holder: NOT APPLICABLE ID NO. NOT APPLICABLE	6)	Existing Licence Holder Address: NOT APPLICABLE			
7)	Type of application: NEW OPERATING LICENCE	8)	Operating Licence Number: NOTAVAILABLE			
9)	Vehicle Type: MINIBUS	10)	1 X 15 (SEATED) + 0 (STANDING)			
11)	Region: ZULULAND					
12.1	2207FP11008Z10047980 - BABANANGO TO JOHANNESBURG					
	FROM BABANANGO TAXI RANK ,ALONG P573,R34 PAST VRYHEID, BLOODRIVER, UTRECHT JOINING THE N11 NORTH, VOLKRUST, STANDERTON, BALFOUR TO THE JUNCTION WITH N11 WITH THE N3 COMING IN PAST HEIDELBERG,M2 OFF-RAMP TO HARROW ROAD, ANDERSON STREET, VON WILLIGH STREET, TO PLEIN STREET RANK AND RETURN ALONG THE SAME ROUTE IN THE RESERVE DIRECTION.					
12.2	2207FP12059J10047981 - BABANANGO TO JOHANNESBURG					
	FROM BABANANGO ALONG R68 THROUGH NQUTHU, BLOOD RIVER AND INTO AND ALONG THE R34, BYPASS UTRECHT, NEWCASTLE, RIGHT INTO THE N11 TO VOLKSRUST TO R23 ALONG R23 INTO N3, BYPASS HEIDELBERG TO M2 TO HARROW ROAD, TO BREE STREET, TO PLEIN STREET TAXI RANK AND RETURN ALONG THE SAME ROUTE.					
12.3	2207FP21004R10047982 - BABANANGO TO DURBAN					
	FROM BABANANGO TAXI RANK ALONG ROAD F573, R34 SOUTH TO R66 P/ GLIDE-OFF-ALTERNATIVE11.1. N2, LEFT M41, LEFT M4, PRINCE ALFRED SI BECOMING ALICE STREET, LEFT ALBERT STREET INTO TAXI RANK AT TE	REET, RIC	SHT ORDNANCE ROAD, RIGHT ALBERT STREET INTO TAXI RANK AT SHT M4 AS ABOVE.11.3. N2, LEFT N3,LEFT OLD DUTCH ROAD,			
12.4	2207FP2206RK10047974 - BABANANGO TO PINETOWN					
	FROM BABANANGO TAXI RANK, ALONG R34 TO ITS JUNCTION WITH R66 T RIGHT ONTO N3 AT SPAGETTI JUNCTION, LEFT M13, RIGHT OLD MAIN ROA ALONG THE SAME ROUTE.					
12.5	5 2207FP2206WA10047973 - BABANANGO TO MANDINI					
	FROM BABANANGO TAXI RANK ALONG R34 JOINING WITH R66 THROUGH RANK AND RETURN ALONG THE SAME ROUTE.	ESHOWE,	GINGINDLOVU BECOMING R102 ONTO P415 TO MANDINI TAXI			
12.6	2207FP2206Y410047977 - BABANANGO TO MELMOTH					
	FROM BABANANGO TAXI RANK, ALONG P573 TO R34 SOUTH TO MELMOTH TAXI RANK AND RETURN ALONG THE SAME ROUTE.					
12.7	2207FP2206YW00047978 - BABANANGO TO MAHLABATHINI					
	FROM BABANANGO TAXI RANK, ALONG P573 TO R34 TO JOIN JUNCTION WITH P301 INTO ULUNDI AND PROCEED ONTO P52/1 TO ITS JUNCTION WITH P244/-1 TO MAHLABATHINI AND RETURN ALONG THE SAME ROUTE EITHER DIRECT FROM ULUNDI OR FROM MAHLABATHINI.					
12.8	12.8 2207FP2207BP10047972 - BABANANGO TO DUNDEE					
	FROM BABANANGO TAXI RANK ALONG P250 BECOMING R68 TO NQUTHU, RETURN ALONG THE SAME ROUTE.	R68 WHIC	H JOINS WITH R33 AND PROCEED TO DUNDEE TAXI RANK AND			
12.9	207FP2207EP10047975 - BABANANGO TO NKANDLA					
	FROM BABANANGO TAXI RANK, ALONG R34 TO JOIN WITH P225 ALONG P2 RETURN ALONG THE SAME ROUTE.	225 TO R68	3,P226 TO ITS JUNCTION WITH P50 TO NKANDLA TAXI RANK AND			
12.10	2207FP2207J510047976 - BABANANGO TO VRYHEID					
	FROM BABANANGO TAXI RANK,ALONG P573 TO R34 NORTH, P47/1, P34/3, STREET,MASON STREET TO RANK AND RETURN ALONG THE SAME ROU		PLAZA RANK STRETCH CRESCENT,MARKET STREET,TRECHT			
12.11	2207FP2207XJ10047971 - BABANANGO TO EMPANGENI	_				
	FROM BABANANGO TAXI RANK ALONG P250 OF,R34 ADJOIN R66 TURN LE BABANANGO ALONG THE SAME ROUTE.	FT INTO 23	80 AND PROCEED TO EMPANGENI A-RANK AND RETURN TO			



LGKZNG17-2019-JUL

REGION: ALL

Application Number: APP0102918 1) 3) Applicant: TN ALWAR ID NO. 4707115104081 Association: CHATSWORTH MINIBUS ASSOCIATION Existing Licence Holder: NOT APPLICABLE 5)

4) Applicant Address: 334 ORIENT DRIVE ISIPINGO KWAZULU NATAL

4133

2)

Existing Licence Holder Address: 6)

NOT APPLICABLE

7) Type of application: ADD AUTHORISATIONS/ROUTES

Vehicle Type: MINIBUS 9١

Region: NINGIZMU 2 11)

ID NO. NOT APPLICABLE

Operating Licence Number: LGKZN1203000557 8)

Gazette Number: LGKZNG17-2019-JUL

1 X 15 (SEATED) + 0 (STANDING) 10)

12.1 KZPRERC2789974 - CHATSWORTH TO SAVANNAH PARK

> FROM PRIVATE CHECKERS RANK IN CHATSWORTH TURN LEFT MAIN ROAD INTO RIGHT BHAKTIVEDANTA SWAMI CIRCLE, LEFT R K KHAN CIRCLE, TURN RIGHT SHALLCROSS ROAD PICK AND DROP, TURN RIGHT RIDGE SHOPPING COMPLEX DROPS AND PICK UP PASSENGERS AND TURN BACK RIGHT INTO SHALLCROSS ROAD, LEFT INTO KLAARWATER ROAD,LEFT HANS DETTMAN HIGHWAY, RIGHT HIGGINSON HIGHWAY, LEFT MEADOCS ROAD, RIGHT SAVANAH DRIVE, INTO THORN TREE, RIGHT PROCEED INTO RIGHT GROSSLAND, LEFT DEMAT ROAD PROCEED STRAIGHT THEN TURN LEFT MAJOLA ROAD INTO RIGHT DEMAT ROAD AND INTAKE ROAD AND RETURN BACK WITH PASSENGERS TO PRIVATE CHECKERS RANK IN CHATSWORTH

12.2 KZPRERC2790023 - CHATSWORTH TO JACOBS

> FROM PRIVATE CHECKERS RANK IN CHATSWORTH TURN LEFT MAIN ROAD, INTO RIGHT BHAKTIVEDANTA SWAMI TO FLORENCE NIGHTINGALE HIGHWAY, LEFT R K KHAN, RIGHT SHALLCROSS JOINS RIGHT HIGGINSON HIGHWAY EAST (M) (WITH PASSENGERS ON), INTO GRIMSBY, LEFT TO SOUTH COAST ROAD, TURN RIGHT BLUFF ROAD (M16), RIGHT CHAMBERLAIN ROAD, LEFT QUALITY STREET, RIGHT LAWLEY STREET DROPS THEN LEFT HIME STREET, THEN RIGHT BROOKLYN ROAD SATTING DOWN PASSENGERS RIGHT SHETLAND ROAD, LEFT CHAMBERLAIN ROAD CIRCLE TO RIGHT THEN, LEFT PHILLIP FRAME, RIGHT BALFOUR ROAD SATTING DOWN PASSENGERS LEFT TO BLUFF ROAD IN RETURN TO CHATSWORTH.

12.3 KZPRERC2790072 - CHATSWORTH TO GALLERIA KZPHERCZ/90072 - CHATSWORTH TO GALLERIA
FROM PRIVATE CHECKERS RANK IN CHATSWORTH TURN LEFT MAIN ROAD, INTO RIGHT BHAKTIVEDANTA SWAMI TO FLORENCE NIGHTINGALE
HIGHWAY, LEFT R K KHAN, RIGHT SHALLCROSS JOINS RIGHT HIGGINSON HIGHWAY EAST (M) (WITH PASSENGERS ON) FROM CHATSWORTH, TURN
RIGHT N2 SOUTH COAST PROCEED THEN TURN LEFT MOSS KOLNIK DRIVE INTO RIGHT ARBOUR ROAD TAXI RANK DROPPING OFF / PICKING UP AND RETURN THE SAME ROUTE IN REVERSE TO CHATSWORTH WITH PASSENGERS

12.4 KZPRERC2790121 - CHATSWORTH TO BURLINGTON

FROM PRIVATE CHECKERS RANK IN CHATSWORTH TURN LEFT MAIN ROAD INTO RIGHT BHAKTIVEDANTA SWAMI CIRCLE, LEFT R K KHAN CIRCLE TURN RIGHT SHALLCROSS ROAD WITH PASSENGERS RIGHT TO BURLINGTON ROAD, SATTING DOWN AND PICK PASSENGERS INTO PIET RETIEF, RIGHT MARTIN ROAD INTO DOWNIE CRESCENT CIRCLE INTO MARTIN ROAD THEN LEFT BURLINGTON ROAD IN REVERSE TO CHATSWORTH.

12.5 KZPRERC2790170 - CHATSWORTH TO NORTHDENE

> FROM PRIVATE CHECKERS RANK IN CHATSWORTH TURN LEFT MAIN ROAD INTO RIGHT BHAKTIVEDANTA SWAMI CIRCLE, LEFT R K KHAN CIRCLE, TURN RIGHT SHALLCROSS ROAD, LEFT HIGGINSON HIGHWAY (M1) WITH PASSENGERS, TURN RIGHT HANS DETTMAN HIGHWAY (M2), TURN RIGHT WILTSHIRE, LEFT BROOCKDALE ROAD PICK AND DROP INTO RITZ ROAD, RIGHT TAGORE ROAD INTO KASHMIR AVE, RIGHT MARCELLINE DRIVE INTO RIGHT BROOCKDALE ROAD, LEFT TO WILTSHIRE, LEFT TO HANS DETTMAN HIGHWAY IN REVERSE WITH PASSENGERS TO CHATSWORTH.



KZPRERC2790170 - CHATSWORTH TO NORTHDENE

12.5

GAZETTE

LGKZNG17-2019-JUL

REGION: ALL

	Province of Kwazulu-Natai				
1)	Application Number: APP0102921	2)	Gazette Number: LGKZNG17-2019-JUL		
3)	Applicant: S ARCHARY ID NO. 6708265139081 Association: CHATSWORTH MINIBUS ASSOCIATION	4)	Applicant Address: 54 MOUNTVIEW DRIVE SILVERGLEN CHATSWORTH 4092		
5)	Existing Licence Holder: NOT APPLICABLE ID NO. NOT APPLICABLE	6)	Existing Licence Holder Address: NOT APPLICABLE		
7)	Type of application: ADD AUTHORISATIONS/ROUTES	8)	Operating Licence Number: LGKZN1203000918		
9)	Vehicle Type: MINIBUS	10)	1 X 13 (SEATED) + 13 (STANDING)		
11)	Region: NINGIZMU 2				
12.1 KZPRERC2789974 - CHATSWORTH TO SAVANNAH PARK					
	FROM PRIVATE CHECKERS RANK IN CHATSWORTH TURN LEFT MAIN ROAD INTO RIGHT BHAKTIVEDANTA SWAMI CIRCLE, LEFT R K KHAN CIRCLE, TURN RIGHT SHALLCROSS ROAD PICK AND DROP, TURN RIGHT RIDGE SHOPPING COMPLEX DROPS AND PICK UP PASSENGERS AND TURN BACK RIGHT INTO SHALLCROSS ROAD, LEFT INTO KLAARWATER ROAD, LEFT HANS DETTMAN HIGHWAY, RIGHT HIGGINSON HIGHWAY, LEFT MEADOCS ROAD, RIGHT SAVANAH DRIVE, INTO THORN TREE, RIGHT PROCEED INTO RIGHT GROSSLAND, LEFT DEMAT ROAD PROCEED STRAIGHT THEN TURN LEFT MAJOLA ROAD INTO RIGHT DEMAT ROAD AND INTAKE ROAD AND RETURN BACK WITH PASSENGERS TO PRIVATE CHECKERS RANK IN CHATSWORTH.				
12.2	KZPRERC2790023 - CHATSWORTH TO JACOBS FROM PRIVATE CHECKERS RANK IN CHATSWORTH TURN LEFT MAI HIGHWAY, LEFT R K KHAN, RIGHT SHALLCROSS JOINS RIGHT HIGG SOUTH COAST ROAD, TURN RIGHT BLUFF ROAD (M16), RIGHT CHAI LEFT HIME STREET, THEN RIGHT BROOKLYN ROAD SATTING DOWN RIGHT THEN, LEFT PHILLIP FRAME, RIGHT BALFOUR ROAD SATTING	INSON HIGHWA MBERLAIN ROAI N PASSENGERS	Y EAST (M) (WITH PASSENGERS ON), INTO GRIMSBY, LEFT TO D, LEFT QUALITY STREET, RIGHT LAWLEY STREET DROPS THEN RIGHT SHETLAND ROAD, LEFT CHAMBERLAIN ROAD CIRCLE TO		
12.3	KZPRERC2790072 - CHATSWORTH TO GALLERIA FROM PRIVATE CHECKERS RANK IN CHATSWORTH TURN LEFT MAIN ROAD, INTO RIGHT BHAKTIVEDANTA SWAMI TO FLORENCE NIGHTINGALE HIGHWAY, LEFT R K KHAN, RIGHT SHALLCROSS JOINS RIGHT HIGGINSON HIGHWAY EAST (M) (WITH PASSENGERS ON) FROM CHATSWORTH, TURN RIGHT NZ SOUTH COAST PROCEED THEN TURN LEFT MOSS KOLINK DRIVE INTO RIGHT ARBOUR ROAD TAXI RANK DROPPING OFF / PICKING UP AND RETURN THE SAME ROUTE IN REVERSE TO CHATSWORTH WITH PASSENGERS.				
12.4	KZPRERC2790121 - CHATSWORTH TO BURLINGTON FROM PRIVATE CHECKERS RANK IN CHATSWORTH TURN LEFT MAIN ROAD INTO RIGHT BHAKTIVEDANTA SWAMI CIRCLE, LEFT R K KHAN CIRCLE TURN RIGHT SHALLCROSS ROAD WITH PASSENGERS RIGHT TO BURLINGTON ROAD, SATTING DOWN AND PICK PASSENGERS INTO PIET RETIEF, RIGHT MARTIN ROAD INTO DOWNIE CRESCENT CIRCLE INTO MARTIN ROAD THEN LEFT BURLINGTON ROAD IN REVERSE TO CHATSWORTH.				

FROM PRIVATE CHECKERS RANK IN CHATSWORTH TURN LEFT MAIN ROAD INTO RIGHT BHAKTIVEDANTA SWAMI CIRCLE, LEFT R K KHAN CIRCLE, TURN RIGHT SHALLCROSS ROAD, LEFT HIGGINSON HIGHWAY (M1) WITH PASSENGERS, TURN RIGHT HANS DETTMAN HIGHWAY (M24), TURN RIGHT WILTSHIRE, LEFT BROOCKDALE ROAD PICK AND DROP INTO RITZ ROAD, RIGHT TAGORE ROAD INTO KASHMIR AVE, RIGHT MARCELLINE DRIVE INTO RIGHT BROOCKDALE ROAD, LEFT TO WILTSHIRE, LEFT TO HANS DETTMAN HIGHWAY IN REVERSE WITH PASSENGERS TO CHATSWORTH.

2)



GAZETTE

LGKZNG17-2019-JUL

REGION: ALL

1) Application Number: APP0102922

3) Applicant: S ARCHARY ID NO. 6708265139081

Association: CHATSWORTH MINIBUS ASSOCIATION

5) Existing Licence Holder: NOT APPLICABLE

ID NO. NOT APPLICABLE

7) Type of application: ADD AUTHORISATIONS/ROUTES

9) Vehicle Type: MINIBUS

11) Region: NINGIZMU 2

4) Applicant Address

Gazette Number: LGKZNG17-2019-JUL

4) Applicant Address: 54 MOUNTVIEW DRIVE SILVERGLEN CHATSWORTH 4092

6) Existing Licence Holder Address:

NOT APPLICABLE

8) Operating Licence Number: LGKZN1203001029

10) 1 X 13 (SEATED) + 0 (STANDING)

12.1 KZPRERC2789974 - CHATSWORTH TO SAVANNAH PARK

FROM PRIVATE CHECKERS RANK IN CHATSWORTH TURN LEFT MAIN ROAD INTO RIGHT BHAKTIVEDANTA SWAMI CIRCLE, LEFT R K KHAN CIRCLE, TURN RIGHT SHALLCROSS ROAD PICK AND DROP, TURN RIGHT RIDGE SHOPPING COMPLEX DROPS AND PICK UP PASSENGERS AND TURN BACK RIGHT INTO SHALLCROSS ROAD, LEFT INTO KLAARWATER ROAD,LEFT HANS DETTMAN HIGHWAY, RIGHT HIGGINSON HIGHWAY, LEFT MEADOCS ROAD, RIGHT SAVANAH DRIVE, INTO THORN TREE, RIGHT PROCEED INTO RIGHT GROSSLAND, LEFT DEMAT ROAD PROCEED STRAIGHT THEN TURN LEFT MAJOLA ROAD INTO RIGHT DEMAT ROAD AND INTAKE ROAD AND RETURN BACK WITH PASSENGERS TO PRIVATE CHECKERS RANK IN CHATSWORTH.

12.2 KZPRERC2790023 - CHATSWORTH TO JACOBS

FROM PRIVATE CHECKERS RANK IN CHATSWORTH TURN LEFT MAIN ROAD, INTO RIGHT BHAKTIVEDANTA SWAMI TO FLORENCE NIGHTINGALE HIGHWAY, LEFT R K KHAN, RIGHT SHALLCROSS JOINS RIGHT HIGGINSON HIGHWAY EAST (M) (WITH PASSENGERS ON), INTO GRIMSBY, LEFT TO SOUTH COAST ROAD, TURN RIGHT BLUFF ROAD (M16), RIGHT CHAMBERLAIN ROAD, LEFT QUALITY STREET, RIGHT LAWLEY STREET DROPS THEN LEFT HIME STREET, THEN RIGHT BROOKLYN ROAD SATTING DOWN PASSENGERS RIGHT SHETLAND ROAD, LEFT CHAMBERLAIN ROAD CIRCLE TO RIGHT THEN, LEFT PHILLIP FRAME, RIGHT BALFOUR ROAD SATTING DOWN PASSENGERS LEFT TO BLUFF ROAD IN RETURN TO CHATSWORTH.

12.3 KZPRERC2790072 - CHATSWORTH TO GALLERIA
FROM PRIVATE CHECKERS RANK IN CHATSWORTH TURN LEFT MAIN ROAD, INTO RIGHT BHAKTIVEDANTA SWAMI TO FLORENCE NIGHTINGALE
HIGHWAY, LEFT R K KHAN, RIGHT SHALLCROSS JOINS RIGHT HIGGINSON HIGHWAY EAST (M) (WITH PASSENGERS ON) FROM CHATSWORTH, TURN
RIGHT NZ SOUTH COAST PROCEED THEN TURN LEFT MOSS KOLNIK DRIVE INTO RIGHT ARBOUR ROAD TAXI RANK DROPPING OFF / PICKING UP AND
RETURN THE SAME ROUTE IN REVERSE TO CHATSWORTH WITH PASSENGERS.

12.4 KZPRERC2790121 - CHATSWORTH TO BURLINGTON

FROM PRIVATE CHECKERS RANK IN CHATSWORTH TURN LEFT MAIN ROAD INTO RIGHT BHAKTIVEDANTA SWAMI CIRCLE, LEFT R K KHAN CIRCLE TURN RIGHT SHALLCROSS ROAD WITH PASSENGERS RIGHT TO BURLINGTON ROAD, SATTING DOWN AND PICK PASSENGERS INTO PIET RETIEF, RIGHT MARTIN ROAD INTO DOWNIE CRESCENT CIRCLE INTO MARTIN ROAD THEN LEFT BURLINGTON ROAD IN REVERSE TO CHATSWORTH.

12.5 KZPRERC2790170 - CHATSWORTH TO NORTHDENE

FROM PRIVATE CHECKERS RANK IN CHATSWORTH TURN LEFT MAIN ROAD INTO RIGHT BHAKTIVEDANTA SWAMI CIRCLE, LEFT R K KHAN CIRCLE, TURN RIGHT SHALLCROSS ROAD, LEFT HIGGINSON HIGHWAY (M) WITH PASSENGERS, TURN RIGHT HANS DETTMAN HIGHWAY (M) TURN RIGHT WILTSHIRE, LEFT BROOCKDALE ROAD PICK AND DROP INTO RIZ ROAD, RIGHT TAGORE ROAD INTO KASHMIR AVE, RIGHT MARCELLINE DRIVE INTO RIGHT BROOCKDALE ROAD, LEFT TO WILTSHIRE, LEFT TO HANS DETTMAN HIGHWAY IN REVERSE WITH PASSENGERS TO CHATSWORTH.



KZPRERC2790170 - CHATSWORTH TO NORTHDENE

12.5

GAZETTE

LGKZNG17-2019-JUL

REGION: ALL

1)	Application Number: APP0102927	2)	Gazette Number: LGKZNG17-2019-JUL			
3)	Applicant: S ARCHARY ID NO. 6708265139081 Association: CHATSWORTH MINIBUS ASSOCIATION	4)	Applicant Address: 54 MOUNTVIEW DRIVE SILVERGLEN CHATSWORTH 4092			
5)	Existing Licence Holder: NOT APPLICABLE ID NO. NOT APPLICABLE	6)	Existing Licence Holder Address: NOT APPLICABLE			
7)	Type of application: ADD AUTHORISATIONS/ROUTES	8)	Operating Licence Number: LGKZN1203001028			
9)	Vehicle Type: MINIBUS	10)	1 X 13 (SEATED) + 0 (STANDING)			
11)	Region: NINGIZMU 2					
12.1	KZPRERC2789974 - CHATSWORTH TO SAVANNAH PARK FROM PRIVATE CHECKERS RANK IN CHATSWORTH TURN LEFT MAIN ROAD INTO RIGHT BHAKTIVEDANTA SWAMI CIRCLE, LEFT R K KHAN CIRCLE, TURN RIGHT SHALLCROSS ROAD PICK AND DROP, TURN RIGHT RIDGE SHOPPING COMPLEX DROPS AND PICK UP PASSENGERS AND TURN BACK RIGHT INTO SHALLCROSS ROAD, LEFT INTO KLAARWATER ROAD, LEFT HANS DETTMAN HIGHWAY, RIGHT HIGGINSON HIGHWAY, LEFT MEADOCS ROAD, RIGHT SAVANAH DRIVE, INTO THORN TREE, RIGHT PROCEED INTO RIGHT GROSSLAND, LEFT DEMAT ROAD PROCEED STRAIGHT THEN TURN LEFT MAJOLA ROAD INTO RIGHT DEMAT ROAD AND INTAKE ROAD AND RETURN BACK WITH PASSENGERS TO PRIVATE CHECKERS RANK IN CHATSWORTH.					
12.2	KZPRERC2790023 - CHATSWORTH TO JACOBS FROM PRIVATE CHECKERS RANK IN CHATSWORTH TURN LEFT MAIN ROAD, INTO RIGHT BHAKTIVEDANTA SWAMI TO FLORENCE NIGHTINGALE HIGHWAY, LEFT R K KHAN, RIGHT SHALLCROSS JOINS RIGHT HIGGINSON HIGHWAY EAST (M) (WITH PASSENGERS ON), INTO GRIMSBY, LEFT TO SOUTH COAST ROAD, TURN RIGHT BLUFF ROAD (M16), RIGHT CHAMBERLAIN ROAD, LEFT QUALITY STREET, RIGHT LAWLEY STREET DROPS THEN LEFT HIME STREET, THEN RIGHT BROOKLYN ROAD SATTING DOWN PASSENGERS RIGHT SHETLAND ROAD, LEFT CHAMBERLAIN ROAD CIRCLE TO RIGHT THEN, LEFT PHILLIP FRAME, RIGHT BALFOUR ROAD SATTING DOWN PASSENGERS LEFT TO BLUFF ROAD IN RETURN TO CHATSWORTH.					
12.3	KZPRERC2790072 - CHATSWORTH TO GALLERIA FROM PRIVATE CHECKERS RANK IN CHATSWORTH TURN LEFT MAIN ROAD, INTO RIGHT BHAKTIVEDANTA SWAMI TO FLORENCE NIGHTINGALE HIGHWAY, LEFT R K KHAN, RIGHT SHALLCROSS JOINS RIGHT HIGGINSON HIGHWAY EAST (M) (WITH PASSENGERS ON) FROM CHATSWORTH, TURN RIGHT N2 SOUTH COAST PROCEED THEN TURN LEFT MOSS KOLNIK DRIVE INTO RIGHT ARBOUR ROAD TAXI RANK DROPPING OFF / PICKING UP AND RETURN THE SAME ROUTE IN REVERSE TO CHATSWORTH WITH PASSENGERS.					
12.4	KZPRERC2790121 - CHATSWORTH TO BURLINGTON FROM PRIVATE CHECKERS RANK IN CHATSWORTH TURN LEFT MAIR TURN RIGHT SHALLCROSS ROAD WITH PASSENGERS RIGHT TO BUI RIGHT MARTIN ROAD INTO DOWNIE CRESCENT CIRCLE INTO MARTI	RLINGTON ROA	AD, SATTING DOWN AND PICK PASSENGERS INTO PIET RETIEF,			

FROM PRIVATE CHECKERS RANK IN CHATSWORTH TURN LEFT MAIN ROAD INTO RIGHT BHAKTIVEDANTA SWAMI CIRCLE, LEFT R K KHAN CIRCLE, TURN RIGHT SHALLCROSS ROAD, LEFT HIGGINSON HIGHWAY (M1) WITH PASSENGERS, TURN RIGHT HANS DETTMAN HIGHWAY (M24), TURN RIGHT WILTSHIRE, LEFT BROOCKDALE ROAD PICK AND DROP INTO RITZ ROAD, RIGHT TAGORE ROAD INTO KASHMIR AVE, RIGHT MARCELLINE DRIVE INTO

RIGHT BROOCKDALE ROAD, LEFT TO WILTSHIRE, LEFT TO HANS DETTMAN HIGHWAY IN REVERSE WITH PASSENGERS TO CHATSWORTH.



LGKZNG17-2019-JUL

REGION: ALL

Application Number: APP0106029 Gazette Number: LGKZNG17-2019-JUL 1) 2) Applicant: NE MNGOMEZULU 3) 4) Applicant Address: ID NO. 6106075488089 P O BOX 77776 Association: ESIKHAWINI TAXI ASSOCIATION **EMPANGENI** 3880 Existing Licence Holder: N NGWANE **Existing Licence Holder Address:** 5) 6) ID NO. 5404110387080 PO BOX 457 **ESIKHAWINI** Type of application: NORMAL TRANSFER 7) 8) Operating Licence Number: LGKZN0703001240 9) Vehicle Type: MINIBUS 10) 1 X 14 (SEATED) + 0 (STANDING) Region: UTHUNGULU 11) 12.1 2207YW2207W300050655 - ESIKHAWINI (MPEMBENI) TO RICHARDS BAY DEPART ESIKHAWINI TAXI RANK, TURN RIGHT INTO MTHOMBONI ROAD, CARRY STRAIGHT ACROSS MDLEBE MPUMA ROBOTS ALONG **18**87 TO MPEMBENI (LEXON TEA ROOM), TURN BACK ALONG **18**87, STRAIGHT DOWN THE B10 (P106), PAST MADLANKALA, TURN RIGHT INTO R34 (JOHN ROSS PARKWAY), TURN LEFT INTO WEST CENTRAL ARTERIAL, CARRY STRAIGHT TO BULLION BOULEVARD, THEN LEFT INTO TAXI CITY RANK RICHARDSBAY ALONG THE SAME ROUTE. 2207YW2207W300050647 - ESIKHAWINI TO RICHARDSBAY 12.2 DEPART ESIKHAWINI TAXI RANK, TURN LEFT INTO MTHOMBONI ROAD, RIGHT INTO MDLEBE MPUMA (EAST), INTO MELONI (F106). CARRY STRAIGHT DOWN THE B10 (P106), PAST MADLANKALA, TURN RIGHT INTO R34 (JOHN ROSS PARKWAY), TURN LEFT WEST CENTRAL ARTERIAL CARRY STRAIGHT INTO BULLION BOULEVARD, THEN TURN LEFT INTO TAXI CITY RANK RICHARDSBAY, RETURN ALONG THE SAME ROUTE. 2207YW2207XJ00050654 - ESIKHAWINI TO EMPANGENI LOT63 12.3 DEPART ESIKHAWINI RANK, TURN LEFT INTO MTHOMBONI ROAD, STRAIGHT INTO D1567, TURN RIGHT INTO N2, LEFT INTO R34 (JOHN ROSS PARKWAY), STRAIGHT INTO MAIN ROAD, OFF LOADING AT SPEEDY, TURN LEFT INTO PRESIDENT SWART AVENUE, OFF LOADING AT CENTRAL PARK, TOTAL GARAGE, TURN RIGHT INTO MAXWELL STREET, THEN LEFT INTO LOT63 TAXI RANK EMPANGENI AND RETURN ALONG THE SAME ROUTE. 12.4 2207YW2207W300050648 - ESIKHAWINI TO RICHARDS BAY VIA ALTON 2. DEPART ESIKHAWINI RANK, LEFT INTO MTHOMBONI ROAD, RIGHT INTO MDLEBE MPUMA (EAST), INTO MELONI (P106), CARRY ON STRAIGHT DOWN THE B10 (P106), PAST MADLANKALA, TURN RIGHT INTO R34 (JOHN ROSS PARKWAY), TURN RIGHT INTO ALUMINA ALLEE,100 METRES AWAY FROM THE ROAD, OFF LOADING AT BUS STOP (MARINGINI), RETURN, STRAIGHT ACROSS ALUMINA ALLEE, OFF LOADING AT AMALGAMATED, ENGINE GARAGE, IKHWEZI DEPORT BELL, SHELL GARAGE, ZCBF, DOLLAR DRIVE, TURN RIGHT AND LEFT INTO BULLION BOULEVARD AND TURN LEFT INTO TAXI RANK RICHARDSBAY, AND RETURN ALONG THE SAME 12.5 2207YW2207XJ00050650 - ESIKHAWINI TO EMPANGENI RAIL

DEPART ESIKHAWINI RANK, TURN LEFT INTO MTHOMBONI ROAD, CARRY STRAIGHT INTO DI567, TURN RIGHT INTO N2 (FREEWAY), TURN LEFT INTO R34 (JOHN ROSS PARKWAY), STRAIGHT INTO TANNER ROAD, OFF LOADING AT KENTUCKY, POST OFFICE, EMRICMOTORS AND TURN LEFT INTO B RANK, OFF LOADING THEN TURN INTO MAIN ROAD, TURN LEFT AND RIGHT GRANTHAM HIGHWAY, BACK INTO 184, TURN RIGHT INTO MAXWELL STREET, THEN LEFT INTO LOT63 TAXI RANK, TURN RIGHT INTO N2 (NGOYA X ROADS) STRAIGHT TO EMPANGNI CIRCLE, LEFT INTO TANNER ROAD, THEN RIGHT INTO B-RANK, TURN RIGHT INTO TANNER ROAD, TURN LEFT INTO MAXWELL STREET, LEFT INTO LOT63, TAXI RANK EMPANGENI AND RETURN ALONG THE SAME ROUTE.

12.6 2207YW2207XJ00050657 - ESIKHAWINI (PORT DUNFORD) TO EMPANGENI

DEPART ESIKHAWINI RANK TO PORT DUNFORD, ALONG 1537 TO KWAMOLI TEA ROOM AND TURN BACK ALONG 1537, TURN LEFT INTO D1597, STRAIGHT TO MASONGO X ROADS, TURN LEFT INTO MDLEBE MPUMA, RIGHT INTO MELONI (P106), CARRY STRAIGHT DOWNTHE B10 (P106), PAST MADLANKAL, TURN LEFT INTO R34 (JOHN ROSS PARKWAY), TURN LEFT INTO TANNER ROAD, OFFLOADING AT KENTUCKY, POST OFFICE, EMRIC MOTORS, LEFT INTO B-RANK, BACK INTO MAIN ROAD, LEFT AND RIGHT INTO GRANTAM HIGHWAY, TURN RIGHT INTO MAXWELL STREET, THEN LEFT INTO LOT 63 TAXI RANK EMPANGNI, AND RETURN ALONG THE SAME ROUTE.

12.7 2207YW21004R10050659 - ESIKHAWINI TO DURBAN

DEPART ESIKHAWINI RANK, CARRY STRAIGHT INTO D1567, TURN LEFT INTO N2 FREEWAY, CARRY ON STRAIGHT AND TURN RIGHT INTO ARGYLE ROAD, TURN LEFT INTO UMGENI ROAD, TURN RIGHT INTO LEOPOLD STREET, OFF LOADING AT DURBAN STATION, CARRY STRAIGHT TO MARKET STREET, OFF LOADING AT BEREA NEW MARKET DURBAN, RETURN ALONG THE SAME ROUTE.

2)

4)



GAZETTE

LGKZNG17-2019-JUL

REGION: ALL

Application Number: APP0106483 1)

3) Applicant: FV KHOZA ID NO. 5112290381084

Association: NGWELEZANE TAXI ASSOCIATION

Existing Licence Holder: NOT APPLICABLE 5)

ID NO. NOT APPLICABLE

Type of application: ADD AUTHORISATIONS/ROUTES 7)

Vehicle Type: MINIBUS 9) Region: UTHUNGULU

11)

EMPANGENI 3880 6)

Existing Licence Holder Address: NOT APPLICABLE

Applicant Address:

O BOX 2048

Operating Licence Number: LGKZN0703000767 8)

Gazette Number: LGKZNG17-2019-JUL

1 X 12 (SEATED) + 0 (STANDING) 10)

12.1

KZPRERC2758810 - NGWELEZANE TAXI RANK TO RICHARDS BAY TAXI RANK
FROM NGWELEZANE TAXI RANK GO STRAIGHT WITH NGWELEZANE ROAD TURN LEFT AT NKANYAMBA IN DUMISANE MAKHAYE TURN LEFT AT INQE
AVENUE PICK AND DROP STRAIGHT AND CROSS INKANYAMBA JOIN & PICK AND DROP THEN TURN RIGHT INTO C24 CROSS INKANYAMBA AGAIN
STRAIGHT INTO B33 PICK AND DROP CROSS INQE AND CONTINUE WITH B33 TURN RIGHT INTO INKANYAMBA STRAIGH THEN TURN LEFT INTO
NGWEEAZNE ROAD MAIN ROAD STRAIGH TURN LEFT INTO NGWELEZANE ROAD MAIN ROAD PICK AND ROP STRAIGHT UP TO CIRCLE AND GO
STRAIGHT TURN LEFT INTO TANNER ROAD STRAIGHT TURN RIGHT INTO JOHN ROSS HIGHWAY (R34) TURN LEFT IN ALUMIA ALLEE DROP OFF ONLY
THEN TURN LEFT AT KRUGER ROAD, TURN LEFT AGAIN INTO RUPP RIFFLE UP TO RICHARDS BAY TAXI RANK DROP OFF AND RETURN WITH
PASSENGEPS LISING THE SAME PROLITE PASSENGERS USING THE SAME ROUTE.

12.2

KZPRERC2758859 - NGWELEZANE TO ALKASTRAND BEACH
FROM NGWELEZANE TAXI RANK GO STRAIGHT WITH NGWELEZANE ROAD TURN LEFT AT NKANYAMBA IN DUMISANE MAKHAYE TURN LEFT AT INQE
AVENUE PICK AND DROP STRAIGHT AND CROSS INKANYAMBA JOIN & PICK AND DROP THEN TURN RIGHT INTO C24 CROSS INKANYAMBA AGAIN
STRAIGHT INTO B33 PICK AND DROP CROSS INQE AND CONTINUE WITH B33 TURN RIGHT INTO INKANYAMBA STRAIGHT THEN TURN LEFT INTO
NGWELEZANE ROAD MAIN ROAD STRAIGHT TURN LEFT INTO NGWELEZANE ROAD MAIN ROAD PICK AND DROP STRAIGHT UP TO CIRCLE AND GO
STRAIGHT TURN LEFT INTO TANNER ROAD STRAIGHT TURN RIGHT INTO JOHN ROSS HIGHWAY (R34) TURN RIGHT INTO BAY VIEW BOULEVARD
STRAIGHT TURN RIGHT INTO OCEAN EDGE UP TO ALKASTRAND BEACH PARKING DROP OFF WAITING FOR PASSENGERS AND RETURN WITH
PASSENGEPS LISING THE SAME POLITE PASSENGERS USING THE SAME ROUTE

FROM NGWELEZANE TAXI RANK GO STRAIGHT WITH NGWELEZANE ROAD TURN LEFT AT NKANYAMBA IN DUMISANE MAKHAYE TURN LEFT AT INQE FROM NGWELEZANE TAXI RANK GO STRAIGHT WITH NGWELEZANE ROAD TORN LEFT AT NKANYAMBA IN DUMISANE MARHAYE TORN LEFT AT INQ AVENUE PICK AND DROP STRAIGHT AND CROSS INKANYAMBA JOIN & PICK AND DROP THEN TURN RIGHT INTO CAY CROSS INKANYAMBA AGAIN STRAIGHT INTO BIS PICK AND DROP CROSS INQE AND CONTINUE WITH B33 TURN RIGHT INTO INKANYAMBA STRAIGHT THEN TURN LEFT INTO NGWELEZANE ROAD MAIN ROAD PIC AND DROP STRAIGHT UP TO CIRCLE AND GO STRAIGHT TURN LEFT INTO NGWELEZANE ROAD MAIN ROAD PIC AND DROP STRAIGHT UP TO CIRCLE AND GO STRAIGHT TURN LEFT INTO TANNER ROAD STRAIGHT TURN LEFT INTO TO THE ALKASTRAND BEACH PARKING STRAIGHT THEN TURN RIGHT INTO HIBBERD DRIVE STREET TURN LEFT INTO OCEAN EDGE STRAIGHT UP TO THE ALKASTRAND BEACH PARKING DROP OFF WAITING FOR PASSENGERS AND RETURN WITH PASSENGERS USING THE SAME ROUTE.

12.3 KZPRERC2758908 - NGWELEZANE TO JUNCTION BUSINESS PARK (JOSS ROSS)

FROM NGWELEZANE APPROVED TAXI RANK INTO NGWELEZANE ROAD TURN LEFT AT CIRCLE INTO R02 (OLD N2) TURN RIGHT INTO R34 JOHN ROSS HIGHWAY STRAIGHT PASS THE BRIDGE TURN RIGHT INTO MELOMED HOSPITAL OFF LOAD PASSENGERS AND LOAD PASSENGERS AND RETURN WITH PASSENGERS JUMP THE R34 INTO TANGAWIZI GARAGE PICK UP PASSENGERS AND RETRUN WITH PASSENGERS USING THE SAME ROUTE.

2)

4)

6)

8)

10)



GAZETTE

LGKZNG17-2019-JUL

REGION: ALL

Operating Licence Number: LGKZN0703000873

Gazette Number: LGKZNG17-2019-JUL

Existing Licence Holder Address:

1 X 15 (SEATED) + 0 (STANDING)

Applicant Address: P O BOX 77956

NOT APPLICABLE

EMPANGENI 3880

Application Number: APP0106493 1)

Applicant: WT MNGOMA 3) ID NO. 6508285557084

Association: NGWELEZANE TAXI ASSOCIATION

Existing Licence Holder: NOT APPLICABLE 5)

ID NO. NOT APPLICABLE

Type of application: ADD AUTHORISATIONS/ROUTES

9) Vehicle Type: MINIBUS

11)

7)

Region: UTHUNGULU

12.1

KZPRERC2758810 - NGWELEZANE TAXI RANK TO RICHARDS BAY TAXI RANK
FROM NGWELEZANE TAXI RANK GO STRAIGHT WITH NGWELEZANE ROAD TURN LEFT AT NKANYAMBA IN DUMISANE MAKHAYE TURN LEFT AT INQE
AVENUE PICK AND DROP STRAIGHT AND CROSS INKANYAMBA JOIN & PICK AND DROP THEN TURN RIGHT INTO C24 CROSS INKANYAMBA AGAIN
STRAIGHT INTO B33 PICK AND DROP CROSS INQE AND CONTINUE WITH B33 TURN RIGHT INTO INKANYAMBA STRAIGH THEN TURN LEFT INTO
NGWEEAZNE ROAD MAIN ROAD STRAIGH TURN LEFT INTO NGWELEZANE ROAD MAIN ROAD PICK AND ROP STRAIGHT UP TO CIRCLE AND GO
STRAIGHT TURN LEFT INTO TANNER ROAD STRAIGHT TURN RIGHT INTO JOHN ROSS HIGHWAY (R34) TURN LEFT IN ALUMIA ALLEE DROP OFF ONLY
THEN TURN LEFT AT KRUGER ROAD, TURN LEFT AGAIN INTO RUPP RIFFLE UP TO RICHARDS BAY TAXI RANK DROP OFF AND RETURN WITH
DASSENGEPS LISING THE SAME POLITE

12.2

PASSENGERS USING THE SAME ROUTE.

KZPRERC2758859 - NGWELEZANE TO ALKASTRAND BEACH
FROM NGWELEZANE TAXI RANK GO STRAIGHT WITH NGWELEZANE ROAD TURN LEFT AT NKANYAMBA IN DUMISANE MAKHAYE TURN LEFT AT INQE
AVENUE PICK AND DROP STRAIGHT AND CROSS INKANYAMBA JOIN & PICK AND DROP THEN TURN RIGHT INTO C24 CROSS INKANYAMBA AGAIN
STRAIGHT INTO B33 PICK AND DROP CROSS INQE AND CONTINUE WITH B33 TURN RIGHT INTO INKANYAMBA STRAIGHT THEN TURN LEFT INTO
NGWELEZANE ROAD MAIN ROAD STRAIGHT TURN LEFT INTO NGWELEZANE ROAD MAIN ROAD PICK AND DROP STRAIGHT UP TO CIRCLE AND GO
STRAIGHT TURN LEFT INTO TANNER ROAD STRAIGHT TURN RIGHT INTO JOHN ROSS HIGHWAY (R34) TURN RIGHT INTO BAY VIEW BOULEVARD
STRAIGHT TURN RIGHT INTO OCEAN EDGE UP TO ALKASTRAND BEACH PARKING DROP OFF WAITING FOR PASSENGERS AND RETURN WITH PASSENGERS USING THE SAME ROUTE.

FROM NGWELEZANE TAXI RANK GO STRAIGHT WITH NGWELEZANE ROAD TURN LEFT AT NKANYAMBA IN DUMISANE MAKHAYE TURN LEFT AT INQE FROM NGWELEZANE TAXI RANK GO STRAIGHT WITH NGWELEZANE ROAD TURK LEFT AT NKANYAMBA IN DUMISANE MARRAYE TURK LEFT AT INC AVENUE PICK AND DROP STRAIGHT AND CROSS INKANYAMBA JOIN & PICK AND DROP THEN TURN RIGHT INTO CAY CROSS INKANYAMBA AGAIN STRAIGHT INTO B33 PICK AND DROP CROSS INQE AND CONTINUE WITH B33 TURN RIGHT INTO INKANYAMBA STRAIGHT THEN TURN LEFT INTO NGWELEZANE ROAD MAIN ROAD STRAIGHT TURN LEFT INTO NGWELEZANE ROAD MAIN ROAD PIC AND DROP STRAIGHT UP TO CIRCLE AND GO STRAIGHT TURN LEFT INTO TANNER ROAD STRAIGHT TURN RIGHT INTO JOHN ROSS HIGHWAY (184) TURN RIGHT INTO BAY VIEW BOULEVARD STRAIGHT THEN TURN RIGHT INTO HIBBERD DRIVE STREET TURN LEFT INTO OCEAN EDGE STRAIGHT UP TO THE ALKASTRAND BEACH PARKING DROP OFF WAITING FOR PASSENGERS AND RETURN WITH PASSENGERS USING THE SAME ROUTE.

12.3 KZPRERC2758908 - NGWELEZANE TO JUNCTION BUSINESS PARK (JOSS ROSS) FROM NGWELEZANE APPROVED TAXI RANK INTO NGWELEZANE ROAD TURN LEFT AT CIRCLE INTO R102 (OLD N2) TURN RIGHT INTO R34 JOHN ROSS HIGHWAY STRAIGHT PASS THE BRIDGE TURN RIGHT INTO MELOMED HOSPITAL OFF LOAD PASSENGERS AND LOAD PASSENGERS AND RETURN WITH PASSENGERS AND THE R34 INTO TANGAWIZI GARAGE PICK UP PASSENGERS AND RETRUN WITH PASSENGERS USING THE SAME ROUTE.



LGKZNG17-2019-JUL

REGION: ALL

Application Number: APP0106494 1)

3) Applicant: TI MDLETSHE ID NO. 6801165543088

Association: NGWELEZANE TAXI ASSOCIATION

Type of application: ADD AUTHORISATIONS/ROUTES

Existing Licence Holder: NOT APPLICABLE

Gazette Number: LGKZNG17-2019-JUL

4) Applicant Address: O. BOX 79325 **EMPANGENI**

Existing Licence Holder Address: 6)

NOT APPLICABLE

ID NO. NOT APPLICABLE

Operating Licence Number: LGKZN0703000848 8)

1 X 15 (SEATED) + 0 (STANDING) 10)

Vehicle Type: MINIBUS 9)

11) Region: UTHUNGULU

5)

7)

KZPRERC2758810 - NGWELEZANE TAXI RANK TO RICHARDS BAY TAXI RANK 12.1

KZPRERC2758810 - NGWELEZANE IAXI RANK IO RICHARDS BAY IAXI RANK
FROM NGWELEZANE TAXI RANK GO STRAIGHT WITH NGWELEZANE ROAD TURN LEFT AT NKANYAMBA IN DUMISANE MAKHAYE TURN LEFT AT INQE
AVENUE PICK AND DROP STRAIGHT AND CROSS INKANYAMBA JOIN & PICK AND DROP THEN TURN RIGHT INTO C24 CROSS INKANYAMBA AGAIN
STRAIGHT INTO B33 PICK AND DROP CROSS INGE AND CONTINUE WITH B33 TURN RIGHT INTO INKANYAMBA STRAIGH THEN TURN LEFT INTO
NGWEEAZNE ROAD MAIN ROAD STRAIGHT TURN LEFT INTO NGWELEZANE ROAD MAIN ROAD PICK AND ROP STRAIGHT UP TO CIRCLE AND GO
STRAIGHT TURN LEFT INTO TANNER ROAD STRAIGHT TURN RIGHT INTO JOHN ROSS HIGHWAY (R4) TURN LEFT IN ALUMIA ALLEE DROP OFF ONLY
THEN TURN LEFT AT RRUGER ROAD, TURN LEFT AGAIN INTO RUPP RIFFLE UP TO RICHARDS BAY TAXI RANK DROP OFF AND RETURN WITH PASSENGERS USING THE SAME ROUTE

12.2

KZPRERC2758859 - NGWELEZANE TO ALKASTRAND BEACH
FROM NGWELEZANE TAXI RANK GO STRAIGHT WITH NGWELEZANE ROAD TURN LEFT AT NKANYAMBA IN DUMISANE MAKHAYE TURN LEFT AT INQE
AVENUE PICK AND DROP STRAIGHT AND CROSS INKANYAMBA JOIN Q PICK AND DROP THEN TURN RIGHT INTO C24 CROSS INKANYAMBA AGAIN
STRAIGHT INTO B33 PICK AND DROP CROSS INQE AND CONTINUE WITH B33 TURN RIGHT INTO INKANYAMBA STRAIGHT THEN TURN LEFT INTO
NGWELEZANE ROAD MAIN ROAD STRAIGHT TURN LEFT INTO NGWELEZANE ROAD MAIN ROAD PICK AND DROP STRAIGHT UP TO CIRCLE AND GO
STRAIGHT TURN LEFT INTO TANNER ROAD STRAIGHT TURN RIGHT INTO JOHN ROSS HIGHWAY (R4) TURN RIGHT INTO BAY VIEW BOULEVARD
STRAIGHT TURN RIGHT INTO OCEAN EDGE UP TO ALKASTRAND BEACH PARKING DROP OFF WAITING FOR PASSENGERS AND RETURN WITH PASSENGERS USING THE SAME ROUTE.

AI TERNATIVE 1

ALTERNATIVE 1
FROM NGWELEZANE TAXI RANK GO STRAIGHT WITH NGWELEZANE ROAD TURN LEFT AT NKANYAMBA IN DUMISANE MAKHAYE TURN LEFT AT INQE
AVENUE PICK AND DROP STRAIGHT AND CROSS INKANYAMBA JOIN & PICK AND DROP THEN TURN RIGHT INTO C24 CROSS INKANYAMBA AGAIN
STRAIGHT INTO B33 PICK AND DROP CROSS INQE AND CONTINUE WITH B33 TURN RIGHT INTO INKANYAMBA STRAIGHT THEN TURN LEFT INTO
NGWELEZANE ROAD MAIN ROAD STRAIGHT TURN LEFT INTO NGWELEZANE ROAD MAIN ROAD PIC AND DROP STRAIGHT UP TO CIRCLE AND GO
STRAIGHT TURN LEFT INTO TANNER ROAD STRAIGHT TURN RIGHT INTO JOHN ROSS HIGHWAY (R4) TURN RIGHT INTO BAY VIEW BOULEVARD
STRAIGHT THEN TURN RIGHT INTO HIBBERD DRIVE STREET TURN LEFT INTO OCEAN EDGE STRAIGHT UP TO THE ALKASTRAND BEACH PARKING
DROP OFF WAITING FOR PASSENGERS AND RETURN WITH PASSENGERS USING THE SAME ROUTE.

12.3

KZPRERC2758908 - NGWELEZANE TO JUNCTION BUSINESS PARK (JOSS ROSS) FROM NGWELEZANE APPROVED TAXI RANK INTO NGWELEZANE ROAD TURN LEFT AT CIRCLE INTO 1902 (OLD N2) TURN RIGHT INTO R34 JOHN ROSS HIGHWAY STRAIGHT PASS THE BRIDGE TURN RIGHT INTO MELOMED HOSPITAL OFF LOAD PASSENGERS AND LOAD PASSENGERS AND RETURN WITH PASSENGERS JUMP THE R34 INTO TANGAWIZI GARAGE PICK UP PASSENGERS AND RETRUN WITH PASSENGERS USING THE SAME ROUTE.

2)

4)

6)

8)

10)



GAZETTE

LGKZNG17-2019-JUL

REGION: ALL

Operating Licence Number: LGKZN0703000291

Gazette Number: LGKZNG17-2019-JUL

Existing Licence Holder Address:

1 X 15 (SEATED) + 0 (STANDING)

Applicant Address:

EMPANGENI RAIL

NOT APPLICABLE

PO BOX 7276

3910

Application Number: APP0106496 1)

Applicant: G MLAMBO 3) ID NO. 6008165531085

Association: NGWELEZANE TAXI ASSOCIATION

Existing Licence Holder: NOT APPLICABLE 5)

Type of application: ADD AUTHORISATIONS/ROUTES 7)

Region: UTHUNGULU

11)

12.1

ID NO. NOT APPLICABLE

9) Vehicle Type: MINIBUS

KZPRERC2758810 - NGWELEZANE TAXI RANK TO RICHARDS BAY TAXI RANK
FROM NGWELEZANE TAXI RANK GO STRAIGHT WITH NGWELEZANE ROAD TURN LEFT AT NKANYAMBA IN DUMISANE MAKHAYE TURN LEFT AT INQE
AVENUE PICK AND DROP STRAIGHT AND CROSS INKANYAMBA JOIN & PICK AND DROP THEN TURN RIGHT INTO C24 CROSS INKANYAMBA AGAIN
STRAIGHT INTO B33 PICK AND DROP CROSS INQE AND CONTINUE WITH B33 TURN RIGHT INTO INKANYAMBA STRAIGH THEN TURN LEFT INTO
NGWEEAZNE ROAD MAIN ROAD STRAIGH TURN LEFT INTO NGWELEZANE ROAD MAIN ROAD PICK AND ROP STRAIGHT UP TO CIRCLE AND GO
STRAIGHT TURN LEFT INTO TANNER ROAD STRAIGHT TURN RIGHT INTO JOHN ROSS HIGHWAY (R34) TURN LEFT IN ALUMIA ALLEE DROP OFF ONLY
THEN TURN LEFT AT KRUGER ROAD, TURN LEFT AGAIN INTO RUPP RIFFLE UP TO RICHARDS BAY TAXI RANK DROP OFF AND RETURN WITH
DASSENGEPS LISING THE SAME POLITE PASSENGERS USING THE SAME ROUTE.

12.2

KZPRERC2758859 - NGWELEZANE TO ALKASTRAND BEACH
FROM NGWELEZANE TAXI RANK GO STRAIGHT WITH NGWELEZANE ROAD TURN LEFT AT NKANYAMBA IN DUMISANE MAKHAYE TURN LEFT AT INQE
AVENUE PICK AND DROP STRAIGHT AND CROSS INKANYAMBA JOIN & PICK AND DROP THEN TURN RIGHT INTO C24 CROSS INKANYAMBA AGAIN
STRAIGHT INTO B33 PICK AND DROP CROSS INQE AND CONTINUE WITH B33 TURN RIGHT INTO INKANYAMBA STRAIGHT THEN TURN LEFT INTO
NGWELEZANE ROAD MAIN ROAD STRAIGHT TURN LEFT INTO NGWELEZANE ROAD MAIN ROAD PICK AND DROP STRAIGHT UP TO CIRCLE AND GO
STRAIGHT TURN LEFT INTO TANNER ROAD STRAIGHT TURN RIGHT INTO JOHN ROSS HIGHWAY (R34) TURN RIGHT INTO BAY VIEW BOULEVARD
STRAIGHT TURN RIGHT INTO OCEAN EDGE UP TO ALKASTRAND BEACH PARKING DROP OFF WAITING FOR PASSENGERS AND RETURN WITH PASSENGERS USING THE SAME ROUTE.

FROM NGWELEZANE TAXI RANK GO STRAIGHT WITH NGWELEZANE ROAD TURN LEFT AT NKANYAMBA IN DUMISANE MAKHAYE TURN LEFT AT INQE FROM NGWELEZANE TAXI RANK GO STRAIGHT WITH NGWELEZANE ROAD TURK LEFT AT NKANYAMBA IN DUMISANE MARRAYE TURK LEFT AT INC AVENUE PICK AND DROP STRAIGHT AND CROSS INKANYAMBA JOIN & PICK AND DROP THEN TURN RIGHT INTO CAY CROSS INKANYAMBA AGAIN STRAIGHT INTO B33 PICK AND DROP CROSS INQE AND CONTINUE WITH B33 TURN RIGHT INTO INKANYAMBA STRAIGHT THEN TURN LEFT INTO NGWELEZANE ROAD MAIN ROAD STRAIGHT TURN LEFT INTO NGWELEZANE ROAD MAIN ROAD PIC AND DROP STRAIGHT UP TO CIRCLE AND GO STRAIGHT TURN LEFT INTO TANNER ROAD STRAIGHT TURN RIGHT INTO JOHN ROSS HIGHWAY (184) TURN RIGHT INTO BAY VIEW BOULEVARD STRAIGHT THEN TURN RIGHT INTO HIBBERD DRIVE STREET TURN LEFT INTO OCEAN EDGE STRAIGHT UP TO THE ALKASTRAND BEACH PARKING DROP OFF WAITING FOR PASSENGERS AND RETURN WITH PASSENGERS USING THE SAME ROUTE.

12.3 KZPRERC2758908 - NGWELEZANE TO JUNCTION BUSINESS PARK (JOSS ROSS) FROM NGWELEZANE APPROVED TAXI RANK INTO NGWELEZANE ROAD TURN LEFT AT CIRCLE INTO R102 (OLD N2) TURN RIGHT INTO R34 JOHN ROSS HIGHWAY STRAIGHT PASS THE BRIDGE TURN RIGHT INTO MELOMED HOSPITAL OFF LOAD PASSENGERS AND LOAD PASSENGERS AND RETURN WITH PASSENGERS AND THE R34 INTO TANGAWIZI GARAGE PICK UP PASSENGERS AND RETRUN WITH PASSENGERS USING THE SAME ROUTE.



LGKZNG17-2019-JUL

REGION: ALL

Gazette Number: LGKZNG17-2019-JUL

Application Number: APP0106499 1)

Applicant: SS BUTHELEZI 3) ID NO. 6207155558088

ID NO. NOT APPLICABLE

Association: NGWELEZANE TAXI ASSOCIATION

4) Applicant Address: O BOX 78019 **EMPANGENI**

Existing Licence Holder Address: 6)

NOT APPLICABLE

Type of application: ADD AUTHORISATIONS/ROUTES 7)

Existing Licence Holder: NOT APPLICABLE

Vehicle Type: MINIBUS 9)

10)

Operating Licence Number: LGKZN0703000180 8) 1 X 15 (SEATED) + 0 (STANDING)

11) Region: UTHUNGULU

5)

KZPRERC2758810 - NGWELEZANE TAXI RANK TO RICHARDS BAY TAXI RANK 12.1

KZPRERC2758810 - NGWELEZANE IAXI RANK IO RICHARDS BAY IAXI RANK
FROM NGWELEZANE TAXI RANK GO STRAIGHT WITH NGWELEZANE ROAD TURN LEFT AT NKANYAMBA IN DUMISANE MAKHAYE TURN LEFT AT INQE
AVENUE PICK AND DROP STRAIGHT AND CROSS INKANYAMBA JOIN & PICK AND DROP THEN TURN RIGHT INTO C24 CROSS INKANYAMBA AGAIN
STRAIGHT INTO B33 PICK AND DROP CROSS INGE AND CONTINUE WITH B33 TURN RIGHT INTO INKANYAMBA STRAIGH THEN TURN LEFT INTO
NGWEEAZNE ROAD MAIN ROAD STRAIGHT TURN LEFT INTO NGWELEZANE ROAD MAIN ROAD PICK AND ROP STRAIGHT UP TO CIRCLE AND GO
STRAIGHT TURN LEFT INTO TANNER ROAD STRAIGHT TURN RIGHT INTO JOHN ROSS HIGHWAY (R4) TURN LEFT IN ALUMIA ALLEE DROP OFF ONLY
THEN TURN LEFT AT RRUGER ROAD, TURN LEFT AGAIN INTO RUPP RIFFLE UP TO RICHARDS BAY TAXI RANK DROP OFF AND RETURN WITH PASSENGERS USING THE SAME ROUTE

12.2

KZPRERC2758859 - NGWELEZANE TO ALKASTRAND BEACH
FROM NGWELEZANE TAXI RANK GO STRAIGHT WITH NGWELEZANE ROAD TURN LEFT AT NKANYAMBA IN DUMISANE MAKHAYE TURN LEFT AT INQE
AVENUE PICK AND DROP STRAIGHT AND CROSS INKANYAMBA JOIN Q PICK AND DROP THEN TURN RIGHT INTO C24 CROSS INKANYAMBA AGAIN
STRAIGHT INTO B33 PICK AND DROP CROSS INQE AND CONTINUE WITH B33 TURN RIGHT INTO INKANYAMBA STRAIGHT THEN TURN LEFT INTO
NGWELEZANE ROAD MAIN ROAD STRAIGHT TURN LEFT INTO NGWELEZANE ROAD MAIN ROAD PICK AND DROP STRAIGHT UP TO CIRCLE AND GO
STRAIGHT TURN LEFT INTO TANNER ROAD STRAIGHT TURN RIGHT INTO JOHN ROSS HIGHWAY (R4) TURN RIGHT INTO BAY VIEW BOULEVARD
STRAIGHT TURN RIGHT INTO OCEAN EDGE UP TO ALKASTRAND BEACH PARKING DROP OFF WAITING FOR PASSENGERS AND RETURN WITH PASSENGERS USING THE SAME ROUTE.

AI TERNATIVE 1

ALTERNATIVE 1
FROM NGWELEZANE TAXI RANK GO STRAIGHT WITH NGWELEZANE ROAD TURN LEFT AT NKANYAMBA IN DUMISANE MAKHAYE TURN LEFT AT INQE
AVENUE PICK AND DROP STRAIGHT AND CROSS INKANYAMBA JOIN & PICK AND DROP THEN TURN RIGHT INTO C24 CROSS INKANYAMBA AGAIN
STRAIGHT INTO B33 PICK AND DROP CROSS INQE AND CONTINUE WITH B33 TURN RIGHT INTO INKANYAMBA STRAIGHT THEN TURN LEFT INTO
NGWELEZANE ROAD MAIN ROAD STRAIGHT TURN LEFT INTO NGWELEZANE ROAD MAIN ROAD PIC AND DROP STRAIGHT UP TO CIRCLE AND GO
STRAIGHT TURN LEFT INTO TANNER ROAD STRAIGHT TURN RIGHT INTO JOHN ROSS HIGHWAY (R4) TURN RIGHT INTO BAY VIEW BOULEVARD
STRAIGHT THEN TURN RIGHT INTO HIBBERD DRIVE STREET TURN LEFT INTO OCEAN EDGE STRAIGHT UP TO THE ALKASTRAND BEACH PARKING
DROP OFF WAITING FOR PASSENGERS AND RETURN WITH PASSENGERS USING THE SAME ROUTE.

12.3

KZPRERC2758908 - NGWELEZANE TO JUNCTION BUSINESS PARK (JOSS ROSS) FROM NGWELEZANE APPROVED TAXI RANK INTO NGWELEZANE ROAD TURN LEFT AT CIRCLE INTO 1902 (OLD N2) TURN RIGHT INTO R34 JOHN ROSS HIGHWAY STRAIGHT PASS THE BRIDGE TURN RIGHT INTO MELOMED HOSPITAL OFF LOAD PASSENGERS AND LOAD PASSENGERS AND RETURN WITH PASSENGERS JUMP THE R34 INTO TANGAWIZI GARAGE PICK UP PASSENGERS AND RETRUN WITH PASSENGERS USING THE SAME ROUTE.



LGKZNG17-2019-JUL

REGION: ALL

Application Number: APP0106500 1)

3) Applicant: JS OLIPHANT ID NO. 5201100259083

Association: NGWELEZANE TAXI ASSOCIATION

Type of application: ADD AUTHORISATIONS/ROUTES

Gazette Number: LGKZNG17-2019-JUL

Applicant Address: 4) PRIVATE BAG X7245 **EMPANGENI**

Existing Licence Holder Address: 6)

NOT APPLICABLE

Existing Licence Holder: NOT APPLICABLE 5) **ID NO. NOT APPLICABLE**

Operating Licence Number: LGKZN0703000685 8)

1 X 15 (SEATED) + 0 (STANDING) 10)

Vehicle Type: MINIBUS 9١

Region: UTHUNGULU 11)

7)

12.1 KZPRERC2758810 - NGWELEZANE TAXI RANK TO RICHARDS BAY TAXI RANK

KZPRERCZ758810 - NGWELEZANE I AXI RANK IO RICHARDS BAY IAXI RANK FOR MEMERICANE TAY RANK GO STRAIGHT WITH NGWELEZANE ROAD TURN LEFT AT NKANYAMBA IN DUMISANE MAKHAYE TURN LEFT AT INQE AVENUE PICK AND DROP STRAIGHT AND CROSS INKANYAMBA JOIN & PICK AND DROP THEN TURN RIGHT INTO C24 CROSS INKANYAMBA AGAIN STRAIGHT INTO B33 PICK AND DROP CROSS INGE AND CONTINUE WITH B33 TURN RIGHT INTO INKANYAMBA STRAIGH THEN TURN LEFT INTO NGWELEZANE ROAD MAIN ROAD PICK AND ROP STRAIGHT UP TO CIRCLE AND GO STRAIGHT TURN LEFT INTO JOHN ROSS HIGHWAY (R4) TURN LEFT IN ALUMIA ALLEE DROP OFF ONLY THEN TURN LEFT AT KRUGER ROAD, TURN LEFT AGAIN INTO RUPP RIFFLE UP TO RICHARDS BAY TAXI RANK DROP OFF AND RETURN WITH PASSENGERS USING THE SAME ROUTE

12.2

KZPRERC2758859 - NGWELEZANE TO ALKASTRAND BEACH
FROM NGWELEZANE TAXI RANK GO STRAIGHT WITH NGWELEZANE ROAD TURN LEFT AT NKANYAMBA IN DUMISANE MAKHAYE TURN LEFT AT INQE
AVENUE PICK AND DROP STRAIGHT AND CROSS INKANYAMBA JOIN Q PICK AND DROP THEN TURN RIGHT INTO C24 CROSS INKANYAMBA AGAIN
STRAIGHT INTO B33 PICK AND DROP CROSS INQE AND CONTINUE WITH B33 TURN RIGHT INTO INKANYAMBA STRAIGHT THEN TURN LEFT INTO
NGWELEZANE ROAD MAIN ROAD STRAIGHT TURN LEFT INTO NGWELEZANE ROAD MAIN ROAD PICK AND DROP STRAIGHT UP TO CIRCLE AND GO
STRAIGHT TURN LEFT INTO TANNER ROAD STRAIGHT TURN RIGHT INTO JOHN ROSS HIGHWAY (R4) TURN RIGHT INTO BAY VIEW BOULEVARD
STRAIGHT TURN RIGHT INTO OCEAN EDGE UP TO ALKASTRAND BEACH PARKING DROP OFF WAITING FOR PASSENGERS AND RETURN WITH PASSENGERS USING THE SAME ROUTE.

PASSENGERS USING THE SAME ROUTE.
ALTERNATIVE 1
FROM NGWELEZANE TAXI RANK GO STRAIGHT WITH NGWELEZANE ROAD TURN LEFT AT NKANYAMBA IN DUMISANE MAKHAYE TURN LEFT AT INQE
AVENUE PICK AND DROP STRAIGHT AND CROSS INKANYAMBA JOIN & PICK AND DROP THEN TURN RIGHT INTO C24 CROSS INKANYAMBA AGAIN
STRAIGHT INTO B33 PICK AND DROP CROSS INQE AND CONTINUE WITH B33 TURN RIGHT INTO INKANYAMBA STRAIGHT THEN TURN LEFT INTO
NGWELEZANE ROAD MAIN ROAD STRAIGHT TURN LEFT INTO NGWELEZANE ROAD MAIN ROAD PIC AND DROP STRAIGHT UP TO CIRCLE AND GO
STRAIGHT TURN LEFT INTO TANNER ROAD STRAIGHT TURN RIGHT INTO JOHN ROSS HIGHWAY (R34) TURN RIGHT INTO BAY VIEW BOULEVARD
STRAIGHT THEN TURN RIGHT INTO HIBBERD DRIVE STREET TURN LEFT INTO OCEAN EDGE STRAIGHT UP TO THE ALKASTRAND BEACH PARKING
DROP OFF WAITING FOR PASSENGERS AND RETURN WITH PASSENGERS USING THE SAME ROUTE.

12.3

KZPRERC2758908 - NGWELEZANE TO JUNCTION BUSINESS PARK (JOSS ROSS)
FROM NGWELEZANE APPROVED TAXI RANK INTO NGWELEZANE ROAD TURN LEFT AT CIRCLE INTO 1802 (OLD N2) TURN RIGHT INTO R34 JOHN ROSS HIGHWAY STRAIGHT PASS THE BRIDGE TURN RIGHT INTO MELOMED HOSPITAL OFF LOAD PASSENGERS AND LOAD PASSENGERS AND RETURN WITH PASSENGERS JUMP THE R34 INTO TANGAWIZI GARAGE PICK UP PASSENGERS AND RETRUN WITH PASSENGERS USING THE SAME ROUTE.



LGKZNG17-2019-JUL

REGION: ALL

Application Number: APP0106503 1)

Applicant: SZ MSANE 3) ID NO. 6802160365089

5)

9)

Association: NGWELEZANE TAXI ASSOCIATION

Gazette Number: LGKZNG17-2019-JUL

4) Applicant Address: O BOX 78800 **EMPANGENI**

Existing Licence Holder Address: 6)

NOT APPLICABLE

Existing Licence Holder: NOT APPLICABLE

Type of application: ADD AUTHORISATIONS/ROUTES 7)

Vehicle Type: MINIBUS

ID NO. NOT APPLICABLE

Operating Licence Number: LGKZN0703000963 8)

1 X 15 (SEATED) + 0 (STANDING) 10)

11) Region: UTHUNGULU

12.1

KZPRERC2758810 - NGWELEZANE TAXI RANK TO RICHARDS BAY TAXI RANK KZPRERC2758810 - NGWELEZANE IAXI RANK IO RICHARDS BAY IAXI RANK
FROM NGWELEZANE TAXI RANK GO STRAIGHT WITH NGWELEZANE ROAD TURN LEFT AT NKANYAMBA IN DUMISANE MAKHAYE TURN LEFT AT INQE
AVENUE PICK AND DROP STRAIGHT AND CROSS INKANYAMBA JOIN & PICK AND DROP THEN TURN RIGHT INTO C24 CROSS INKANYAMBA AGAIN
STRAIGHT INTO B33 PICK AND DROP CROSS INGE AND CONTINUE WITH B33 TURN RIGHT INTO INKANYAMBA STRAIGH THEN TURN LEFT INTO
NGWEEAZNE ROAD MAIN ROAD STRAIGHT TURN LEFT INTO NGWELEZANE ROAD MAIN ROAD PICK AND ROP STRAIGHT UP TO CIRCLE AND GO
STRAIGHT TURN LEFT INTO TANNER ROAD STRAIGHT TURN RIGHT INTO JOHN ROSS HIGHWAY (R4) TURN LEFT IN ALUMIA ALLEE DROP OFF ONLY
THEN TURN LEFT AT RRUGER ROAD, TURN LEFT AGAIN INTO RUPP RIFFLE UP TO RICHARDS BAY TAXI RANK DROP OFF AND RETURN WITH PASSENGERS USING THE SAME ROUTE

12.2

KZPRERC2758859 - NGWELEZANE TO ALKASTRAND BEACH
FROM NGWELEZANE TAXI RANK GO STRAIGHT WITH NGWELEZANE ROAD TURN LEFT AT NKANYAMBA IN DUMISANE MAKHAYE TURN LEFT AT INQE
AVENUE PICK AND DROP STRAIGHT AND CROSS INKANYAMBA JOIN Q PICK AND DROP THEN TURN RIGHT INTO C24 CROSS INKANYAMBA AGAIN
STRAIGHT INTO B33 PICK AND DROP CROSS INQE AND CONTINUE WITH B33 TURN RIGHT INTO INKANYAMBA STRAIGHT THEN TURN LEFT INTO
NGWELEZANE ROAD MAIN ROAD STRAIGHT TURN LEFT INTO NGWELEZANE ROAD MAIN ROAD PICK AND DROP STRAIGHT UP TO CIRCLE AND GO
STRAIGHT TURN LEFT INTO TANNER ROAD STRAIGHT TURN RIGHT INTO JOHN ROSS HIGHWAY (R4) TURN RIGHT INTO BAY VIEW BOULEVARD
STRAIGHT TURN RIGHT INTO OCEAN EDGE UP TO ALKASTRAND BEACH PARKING DROP OFF WAITING FOR PASSENGERS AND RETURN WITH PASSENGERS USING THE SAME ROUTE.

AI TERNATIVE 1

ALTERNATIVE 1
FROM NGWELEZANE TAXI RANK GO STRAIGHT WITH NGWELEZANE ROAD TURN LEFT AT NKANYAMBA IN DUMISANE MAKHAYE TURN LEFT AT INQE
AVENUE PICK AND DROP STRAIGHT AND CROSS INKANYAMBA JOIN & PICK AND DROP THEN TURN RIGHT INTO C24 CROSS INKANYAMBA AGAIN
STRAIGHT INTO B33 PICK AND DROP CROSS INQE AND CONTINUE WITH B33 TURN RIGHT INTO INKANYAMBA STRAIGHT THEN TURN LEFT INTO
NGWELEZANE ROAD MAIN ROAD STRAIGHT TURN LEFT INTO NGWELEZANE ROAD MAIN ROAD PIC AND DROP STRAIGHT UP TO CIRCLE AND GO
STRAIGHT TURN LEFT INTO TANNER ROAD STRAIGHT TURN RIGHT INTO JOHN ROSS HIGHWAY (R4) TURN RIGHT INTO BAY VIEW BOULEVARD
STRAIGHT THEN TURN RIGHT INTO HIBBERD DRIVE STREET TURN LEFT INTO OCEAN EDGE STRAIGHT UP TO THE ALKASTRAND BEACH PARKING
DROP OFF WAITING FOR PASSENGERS AND RETURN WITH PASSENGERS USING THE SAME ROUTE.

KZPRERC2758908 - NGWELEZANE TO JUNCTION BUSINESS PARK (JOSS ROSS) FROM NGWELEZANE APPROVED TAXI RANK INTO NGWELEZANE ROAD TURN LEFT AT CIRCLE INTO 1902 (OLD N2) TURN RIGHT INTO R34 JOHN ROSS 12.3 HIGHWAY STRAIGHT PASS THE BRIDGE TURN RIGHT INTO MELOMED HOSPITAL OFF LOAD PASSENGERS AND LOAD PASSENGERS AND RETURN WITH PASSENGERS JUMP THE R34 INTO TANGAWIZI GARAGE PICK UP PASSENGERS AND RETRUN WITH PASSENGERS USING THE SAME ROUTE.



LGKZNG17-2019-JUL

REGION: ALL

1) Application Number: APP0106591

 Applicant: BA MNGOMA ID NO. 4712255270080

Association: INANDA TAXI OWNERS ASSOCIATION

5) Existing Licence Holder: NOT APPLICABLE

ID NO. NOT APPLICABLE

7) Type of application: ADD AUTHORISATIONS/ROUTES

9) Vehicle Type: MINIBUS

11) Region: GREATER NORTH

2) Gazette Number: LGKZNG17-2019-JUL

4) Applicant Address: C 341 UMGABABA ROAD KWAMASHU

4360

6) Existing Licence Holder Address:

NOT APPLICABLE

8) Operating Licence Number: LGKZN1403001944

10) 1 X 16 (SEATED) + 0 (STANDING)

12.1 KZPRERC2716866 - EMTSHEBHENI/BHAMBAYI TO PINETOWN

FROM EMTSHEBENI TAXI RANK LEFT TO M25, PICK UP PASSENGERS, LEFT TO ANATORIA, PICK UP PASSENGERS, RIGHT TO XOLANI MNGADI, PICK UP PASSENGERS, RIGHT TO JABU BLOSE, RIGHT TO PAT MARSHALL, AND RETURN BACK ON PAT MARSHALL, LEFT TO MACHWANE MZIMELA ROAD, RIGHT TO MAINTELA ROAD, RIGHT TO WINTEL CITY, PASS RAMA TUCK SHOP, LEFT TO MACHWANE MZIMELA ROAD, RIGHT TO UNNAMED ROAD, RIGHT TO UNNAMED ROAD AGAIN, RETURN BACK ON UNNAMED ROAD IN WHITE CITY, LEFT TO UNNAMED ROAD, LEFT TO BEN MGOBHOZI CLOSE, LEFT TO MACHWANE MZIMELA ROAD, RIGHT TO SIPHO DUBE ROAD, LEFT TO MBUSO SHANGASE ROAD, RIGHT TO GUGU NGUBANE STREET, LEFT TO UNNAMED ROAD, LEFT TO UNNAMED ROAD, LEFT TO M25, RIGHT TO M5, LEFT TO SHEPSTONE ROAD, RIGHT TO CROMPTON ROAD, RIGHT TO JOSIAH GUMEDE, INTO HENRY PENNINGTON ROAD, BECOMES RICHMOND ROAD, LEFT TO ANDERSON, RIGHT TO KINGS ROAD, INTO RANK NO.149 IN PINETOWN NEXT TO CHICKEN LICKEN AND RETURN ON THE SAME ROUTE.

ALTERNATIVE ROUTE TO PINETOWN

FROM EMTSHEBENI TAXI RANK LEFT TO M25, PICK UP PASSENGERS, LEFT TO ANATORIA, PICK UP PASSENGERS, RIGHT TO XOLANI MNGADI, PICK UP PASSENGERS, RIGHT TO JABU BLOSE, RIGHT TO PAT MARSHALL, AND RETURN BACK ON PAT MARSHALL, LEFT TO MACHWANE MZIMELA ROAD, RIGHT TO MADALA NJIYELA ROAD, RIGHT TO WHITE CITY, PASS RAMA TUCK SHOP, LEFT TO MACHWANE MZIMELA ROAD, RIGHT TO UNNAMED ROAD, RIGHT TO UNNAMED ROAD, RIGHT TO UNNAMED ROAD, LEFT TO BEN MGOBHOZI CLOSE, LEFT TO MACHWANE MZIMELA ROAD, RIGHT TO SIPHO DUBE ROAD, LEFT TO MBUSO SHANGASE ROAD, RIGHT TO GUD NGUBANE STREET, LEFT TO UNNAMED ROAD, LEFT TO UNNAMED ROAD, LEFT TO M25, PICK UP PASSENGERS, RIGHT TO JOIN N2, OFFRAMP TO M19, OFFRAMP TO ST. JOHNS AVENUE, RIGHT TO JOSIAH GUMEDE, RIGHT TO ALEXANDRA ROAD, SET DOWN PASSENGERS, RIGHT TO TRAFFORD ROAD, INTO HENRY PENNINGTON ROAD, BECOMES RICHMOND ROAD, LEFT TO ANDERSON, RIGHT TO KINGS ROAD, INTO RANK NO. 149 IN PINETOWN NEXT TO CHICKEN LICKEN AND RETURN ON THE SAME ROUTE.

NOTE: ON RETURN TRIP THE VEHICLE SETS DOWN PASSENGERS FROM M25 AND AROUND INANDA AREA.



LGKZNG17-2019-JUL

REGION: ALL

Application Number: APP0106595

Applicant: BB MCHUNU 3) ID NO. 6110305425085

1)

5)

Association: INANDA TAXI OWNERS ASSOCIATION

Gazette Number: LGKZNG17-2019-JUL 2)

4) Applicant Address: 519 ALEXANDER ROAD

BIZLEY

PIETERMARITZBURG KWA-ZULU NATAL

3201

Existing Licence Holder Address: NOT APPLICABLE 6)

Type of application: ADD AUTHORISATIONS/ROUTES 7)

Vehicle Type: MINIBUS 9)

Existing Licence Holder: NOT APPLICABLE **ID NO.** NOT APPLICABLE

11) Region: GREATER NORTH

Operating Licence Number: LGKZN1403001946 8)

1 X 15 (SEATED) + 0 (STANDING) 10)

12.1 KZPRERC2716866 - EMTSHEBHENI/BHAMBAYI TO PINETOWN

> FROM EMTSHEBENI TAXI RANK LEFT TO M25, PICK UP PASSENGERS, LEFT TO ANATORIA, PICK UP PASSENGERS, RIGHT TO XOLANI MNGADI, PICK UP PASSENGERS, RIGHT TO JABU BLOSE, RIGHT TO PAT MARSHALL, AND RETURN BACK ON PAT MARSHALL, LEFT TO MACHWANE MZIMELA ROAD, RIGH PASSENGERS, RIGHT TO JABU BLOSE, RIGHT TO PAT MARSHALL, AND RETURN BACK ON PAT MARSHALL, LEFT TO MACHWANE MZIMELA ROAD, RIGHT TO UNNAMED ROAD, RIGHT TO MACHWANE MZIMELA ROAD, RIGHT TO UNNAMED ROAD, RIGHT TO BEN MGOBHOZI CLOSE, LEFT TO MACHWANE MZIMELA ROAD, RIGHT TO SIPHO DUBE ROAD, LEFT TO MBUSO SHANGASE ROAD, RIGHT TO GUGU NGUBANE STREET, LEFT TO UNNAMED ROAD, LEFT TO UNNAMED ROAD, LEFT TO UNNAMED ROAD, RIGHT TO GUGU NGUBANE STREET, LEFT TO UNNAMED ROAD, LEFT TO UNNAMED ROAD, RIGHT TO GROMPTON ROAD, RIGHT TO GOOD ROAD, RIGHT TO GROMPTON ROAD, RIGHT TO GOOD ROAD, RIGHT TO GROMPTON ROAD, RIGHT TO GOOD ROAD, RIGHT TO KINGS ROAD, INTO RANK NO.149 IN PINETOWN NEXT TO CHICKEN LICKEN AND RETURN ON THE SAME ROUTE

ALTERNATIVE ROUTE TO PINETOWN

FROM EMTSHEBENI TAXI RANK LEFT TO M25, PICK UP PASSENGERS, LEFT TO ANATORIA, PICK UP PASSENGERS, RIGHT TO XOLANI MNGADI, PICK UP PASSENGERS, RIGHT TO JABU BLOSE, RIGHT TO PAT MARSHALL, AND RETURN BACK ON PAT MARSHALL, LEFT TO MACHWANE MZIMELA ROAD, RIGHT TO MADALA NJIYELA ROAD, RIGHT TO WHITE CITY, PASS RAMA TUCK SHOP, LEFT TO MACHWANE MZIMELA ROAD, RIGHT TO UNNAMED ROAD, RIGHT TO UNNAMED ROAD ROAD, RIGHT TO BEN MGOBHOZI CLOSE, LEFT TO MACHWANE MZIMELA ROAD, RIGHT TO SIPHO DUBE ROAD, LEFT TO MBUSO SHANGASE ROAD, RIGHT TO GUGU NGUBANE STREET, LEFT TO UNNAMED ROAD, LEFT TO UNNAMED ROAD, LEFT TO MSSENGERS, RIGHT TO JOIN N2, OFFRAMP TO M19, OFFRAMP TO ST. JOHNS AVENUE, RIGHT TO JOSIAH GUMEDE, RIGHT TO ALEXANDRA ROAD, SET DOWN PASSENGERS, RIGHT TO TRAFFORD ROAD, INTO HENRY PENNINGTON ROAD, BECOMES RICHMOND ROAD, LEFT TO ANDERSON, RIGHT TO KINGS ROAD, INTO RANK NO. 149 IN PINETOWN NEXT TO CHICKEN LICKEN AND RETURN ON THE SAME ROUTE.



LGKZNG17-2019-JUL

REGION: ALL

1) Application Number: APP0107645

3) Applicant: SM NDLOVU ID NO. 6701285258080

Association: INANDA TAXI OWNERS ASSOCIATION

2) Gazette Number: LGKZNG17-2019-JUL

4) Applicant Address: E1468 NTUZUMA MTHIYANE RD NTUZUMA DURBAN

4000

6) Existing Licence Holder Address:

NOT APPLICABLE

Existing Licence Holder: NOT APPLICABLE

9) Vehicle Type: MINIBUS

5)

7)

11) Region: GREATER NORTH

ID NO. NOT APPLICABLE

8) Operating Licence Number: LGKZN1403000980

10) 1 X 15 (SEATED) + 0 (STANDING)

12.1 KZPRERC2716866 - EMTSHEBHENI/BHAMBAYI TO PINETOWN

Type of application: ADD AUTHORISATIONS/ROUTES

FROM EMTSHEBENI TAXI RANK LEFT TO M25, PICK UP PASSENGERS, LEFT TO ANATORIA, PICK UP PASSENGERS, RIGHT TO XOLANI MNGADI, PICK UP PASSENGERS, RIGHT TO JABU BLOSE, RIGHT TO PAT MARSHALL, AND RETURN BACK ON PAT MARSHALL, LEFT TO MACHWANE MZIMELA ROAD, RIGHT TO WHITE CITY, PASS RAMA TUCK SHOP, LEFT TO MACHWANE MZIMELA ROAD, RIGHT TO UNNAMED ROAD, RIGHT TO UNNAMED ROAD AGAIN, RETURN BACK ON UNNAMED ROAD IN WHITE CITY, LEFT TO UNNAMED ROAD, LEFT TO BEN MGOBHOZI CLOSE, LEFT TO MACHWANE MZIMELA ROAD, RIGHT TO SIPHO DUBE ROAD, LEFT TO MBUSO SHANGASE ROAD, RIGHT TO GUGU NGUBANE STREET, LEFT TO UNNAMED ROAD, LEFT TO UNNAMED ROAD, LEFT TO WEST, RIGHT TO SHEPSTONE ROAD, RIGHT TO CROMPTON ROAD, RIGHT TO JOSIAH GUMEDE, INTO HENRY PENNINGTON ROAD, BECOMES RICHMOND ROAD, LEFT TO ANDERSON, RIGHT TO KINGS ROAD, INTO RANK NO.149 IN PINETOWN NEXT TO CHICKEN LICKEN AND RETURN ON THE SAME ROUTE.

ALTERNATIVE ROUTE TO PINETOWN

FROM EMTSHEBENI TAXI RANK LEFT TO M25, PICK UP PASSENGERS, LEFT TO ANATORIA, PICK UP PASSENGERS, RIGHT TO XOLANI MNGADI, PICK UP PASSENGERS, RIGHT TO JABU BLOSE, RIGHT TO PAT MARSHALL, AND RETURN BACK ON PAT MARSHALL, LEFT TO MACHWANE MZIMELA ROAD, RIGHT TO MADALA NJIYELA ROAD, RIGHT TO WHITE CITY, PASS RAMA TUCK SHOP, LEFT TO MACHWANE MZIMELA ROAD, RIGHT TO UNNAMED ROAD, RIGHT TO UNNAMED ROAD, LEFT TO BEN MGOBHOZI CLOSE, LEFT TO MACHWANE MZIMELA ROAD, RIGHT TO SIPHO DUBE ROAD, LEFT TO MBUSO SHANGASE ROAD, RIGHT TO GUGU NGUBANE STREET, LEFT TO UNNAMED ROAD, LEFT TO UNNAMED ROAD, LEFT TO UNNAMED ROAD, LEFT TO W25, PICK UP PASSENGERS, RIGHT TO JOIN N2, OFFRAMP TO M19, OFFRAMP TO ST. JOHNS AVENUE, RIGHT TO JOSIAH GUMEDE, RIGHT TO ALEXANDRA ROAD, SET DOWN PASSENGERS, RIGHT TO TRAFFORD ROAD, INTO HENRY PENNINGTON ROAD, BECOMES RICHMOND ROAD, LEFT TO ANDERSON, RIGHT TO KINGS ROAD, INTO RANK NO. 149 IN PINETOWN NEXT TO CHICKEN LICKEN AND RETURN ON THE SAME ROUTE.



LGKZNG17-2019-JUL

REGION: ALL

1) Application Number: APP0107649

3) Applicant: NO MKHWANAZI ID NO. 6212215779088

Association: INANDA TAXI OWNERS ASSOCIATION

Existing Licence Holder: NOT APPLICABLE

ID NO. NOT APPLICABLE

7) Type of application: ADD AUTHORISATIONS/ROUTES

9) Vehicle Type: MINIBUS

5)

11) Region: GREATER NORTH

2) Gazette Number: LGKZNG17-2019-JUL

4) Applicant Address: 82 ROAD 1 CHESTERVILLE, DURBAN KWA ZULU NATAL 4091

6) Existing Licence Holder Address:

NOT APPLICABLE

8) Operating Licence Number: LGKZN1403000722

10) 1 X 15 (SEATED) + 0 (STANDING)

12.1 KZPRERC2716866 - EMTSHEBHENI/BHAMBAYI TO PINETOWN

FROM EMTSHEBENI TAXI RANK LEFT TO M25, PICK UP PASSENGERS, LEFT TO ANATORIA, PICK UP PASSENGERS, RIGHT TO XOLANI MNGADI, PICK UP PASSENGERS, RIGHT TO JABU BLOSE, RIGHT TO PAT MARSHALL, AND RETURN BACK ON PAT MARSHALL, LEFT TO MACHWANE MZIMELA ROAD, RIGHT TO MADALA NJIYELA ROAD, RIGHT TO WHITE CITY, PASS RAMA TUCK SHOP, LEFT TO MACHWANE MZIMELA ROAD, RIGHT TO UNNAMED ROAD, RIGHT TO UNNAMED ROAD AGAIN, RETURN BACK ON UNNAMED ROAD IN WHITE CITY, LEFT TO UNNAMED ROAD, LEFT TO BEN MGOBHOZI CLOSE, LEFT TO MACHWANE MZIMELA ROAD, RIGHT TO SIPHO DUBE ROAD, LEFT TO MBUSO SHANGASE ROAD, RIGHT TO GUGU NGUBANE STREET, LEFT TO UNNAMED ROAD, LEFT TO UNNAMED ROAD, LEFT TO WES, RIGHT TO MS, LEFT TO SHEPSTONE ROAD, RIGHT TO CROMPTON ROAD, RIGHT TO JOSIAH GUMEDE, INTO HENRY PENNINGTON ROAD, BECOMES RICHMOND ROAD, LEFT TO ANDERSON, RIGHT TO KINGS ROAD, INTO RANK NO.149 IN PINETOWN NEXT TO CHICKEN LICKEN AND RETURN ON THE SAME ROUTE.

ALTERNATIVE ROUTE TO PINETOWN

FROM EMTSHEBENI TAXI RANK LEFT TO M25, PICK UP PASSENGERS, LEFT TO ANATORIA, PICK UP PASSENGERS, RIGHT TO XOLANI MNGADI, PICK UP PASSENGERS, RIGHT TO JABU BLOSE, RIGHT TO PAT MARSHALL, AND RETURN BACK ON PAT MARSHALL, LEFT TO MACHWANE MZIMELA ROAD, RIGHT TO UNNAMED ROAD, RIGHT TO MACHWANE MZIMELA ROAD, RIGHT TO UNNAMED ROAD, RIGHT TO UNNAMED ROAD, RIGHT TO UNNAMED ROAD AGAIN, RETURN BACK ON UNNAMED ROAD IN WHITE CITY, LEFT TO UNNAMED ROAD, LEFT TO BEN MGOBHOZI CLOSE, LEFT TO MACHWANE MZIMELA ROAD, RIGHT TO SIPHO DUBE ROAD, LEFT TO MBUSO SHANGASE ROAD, RIGHT TO GUGU NGUBANE STREET, LEFT TO UNNAMED ROAD, LEFT TO UNNAMED ROAD AGAIN, LEFT TO WES, PICK UP PASSENGERS, RIGHT TO JOIN N2, OFFRAMP TO M19, OFFRAMP TO ST. JOHNS AVENUE, RIGHT TO JOSIAH GUMEDE, RIGHT TO ALEXANDRA ROAD, SET DOWN PASSENGERS, RIGHT TO TRAFFORD ROAD, INTO HENRY PENNINGTON ROAD, BECOMES RICHMOND ROAD, LEFT TO ANDERSON, RIGHT TO KINGS ROAD, INTO RANK NO. 149 IN PINETOWN NEXT TO CHICKEN LICKEN AND RETURN ON THE SAME ROUTE.



LGKZNG17-2019-JUL

REGION: ALL

Application Number: APP0107651 1)

Applicant: S MCHUNU 3) ID NO. 9003200551088

Association: INANDA TAXI OWNERS ASSOCIATION

Existing Licence Holder: NOT APPLICABLE 5)

ID NO. NOT APPLICABLE

Gazette Number: LGKZNG17-2019-JUL 2)

4) Applicant Address M196 FEZELA ROAD KWAMASHU

4359

Existing Licence Holder Address: 6)

NOT APPLICABLE

Type of application: ADD AUTHORISATIONS/ROUTES 7)

9) Vehicle Type: MINIBUS Region: GREATER NORTH

11)

Operating Licence Number: LGKZN1403001321 8)

1 X 15 (SEATED) + 0 (STANDING) 10)

12.1 KZPRERC2716866 - EMTSHEBHENI/BHAMBAYI TO PINETOWN

FROM EMTSHEBENI TAXI RANK LEFT TO M25, PICK UP PASSENGERS, LEFT TO ANATORIA, PICK UP PASSENGERS, RIGHT TO XOLANI MNGADI, PICK UP PASSENGERS, RIGHT TO JABU BLOSE, RIGHT TO PAT MARSHALL, AND RETURN BACK ON PAT MARSHALL, LEFT TO MACHWANE MZIMELA ROAD, RIGHT TO MAINTELA ROAD, RIGHT TO WINTEL CITY, PASS RAMA TUCK SHOP, LEFT TO MACHWANE MZIMELA ROAD, RIGHT TO UNNAMED ROAD, RIGHT TO UNNAMED ROAD AGAIN, RETURN BACK ON UNNAMED ROAD IN WHITE CITY, LEFT TO UNNAMED ROAD, LEFT TO BEN MGOBHOZI CLOSE, LEFT TO MACHWANE MZIMELA ROAD, RIGHT TO SIPHO DUBE ROAD, LEFT TO MBUSO SHANGASE ROAD, RIGHT TO GUGU NGUBANE STREET, LEFT TO UNNAMED ROAD, LEFT TO UNNAMED ROAD, LEFT TO M25, RIGHT TO M5, LEFT TO SHEPSTONE ROAD, RIGHT TO CROMPTON ROAD, RIGHT TO JOSIAH GUMEDE, INTO HENRY PENNINGTON ROAD, BECOMES RICHMOND ROAD, LEFT TO ANDERSON, RIGHT TO KINGS ROAD, INTO RANK NO.149 IN PINETOWN NEXT TO CHICKEN LICKEN AND RETURN ON THE SAME ROUTE.

ALTERNATIVE ROUTE TO PINETOWN

FROM EMTSHEBENI TAXI RANK LEFT TO M25, PICK UP PASSENGERS, LEFT TO ANATORIA, PICK UP PASSENGERS, RIGHT TO XOLANI MNGADI, PICK UP PASSENGERS, RIGHT TO JABU BLOSE, RIGHT TO PAT MARSHALL, AND RETURN BACK ON PAT MARSHALL, LEFT TO MACHWANE MZIMELA ROAD, RIGHT TO WHITE CITY, PASS RAMA TUCK SHOP, LEFT TO MACHWANE MZIMELA ROAD, RIGHT TO UNNAMED ROAD, RIGHT TO UNNAMED ROAD AGAIN, RETURN BACK ON UNNAMED ROAD IN WHITE CITY, LEFT TO MACHWANE MZIMELA ROAD, RIGHT TO SIPHO DUBE ROAD, LEFT TO MBUSO SHANGASE ROAD, RIGHT TO GUGU NGUBANE STREET, LEFT TO UNNAMED ROAD, LEFT TO UNNAMED ROAD, LEFT TO UNNAMED ROAD, LEFT TO WASSENGERS, RIGHT TO JOIN NZ, OFFRAMP TO M19, OFFRAMP TO ST. JOHNS AVENUE, RIGHT TO JOSIAH GUMEDE, RIGHT TO ALEXANDRA ROAD, SET DOWN PASSENGERS, RIGHT TO TRAFFORD ROAD, INTO HENRY PENNINGTON ROAD, BECOMES RICHMOND ROAD, LEFT TO ANDERSON, RIGHT TO KINGS ROAD, INTO RANK NO. 149 IN PINETOWN NEXT TO CHICKEN LICKEN AND RETURN ON THE SAME POLITE LICKEN AND RETURN ON THE SAME ROUTE



LGKZNG17-2019-JUL

REGION: ALL

1) Application Number: APP0108558

3) Applicant: SS NKABINDE ID NO. 6203265790083

Association: INANDA TAXI OWNERS ASSOCIATION

2) Gazette Number: LGKZNG17-2019-JUL

4) Applicant Address: P O BOX 43305 INANDA KWAZULU NATAL

4310

6) Existing Licence Holder Address:

NOT APPLICABLE

Existing Licence Holder: NOT APPLICABLE

9) Vehicle Type: MINIBUS

ID NO. NOT APPLICABLE

Region: GREATER NORTH

5)

7)

11)

8) Operating Licence Number: LGKZN1403001022

10) 1 X 15 (SEATED) + 0 (STANDING)

12.1 KZPRERC2716866 - EMTSHEBHENI/BHAMBAYI TO PINETOWN

Type of application: ADD AUTHORISATIONS/ROUTES

FROM EMTSHEBENI TAXI RANK LEFT TO M25, PICK UP PASSENGERS, LEFT TO ANATORIA, PICK UP PASSENGERS, RIGHT TO XOLANI MNGADI, PICK UP PASSENGERS, RIGHT TO JABU BLOSE, RIGHT TO PAT MARSHALL, AND RETURN BACK ON PAT MARSHALL, LEFT TO MACHWANE MZIMELA ROAD, RIGHT TO MANDED ROAD, RIGHT TO MADALA NJIYELA ROAD, RIGHT TO UNNAMED ROAD, RIGHT TO UNNAMED ROAD RIGHT TO UNNAMED ROAD AGAIN, RETURN BACK ON UNNAMED ROAD IN WHITE CITY, LEFT TO MACHWANE MZIMELA ROAD, RIGHT TO BEN MGOBHOZI CLOSE, LEFT TO MACHWANE MZIMELA ROAD, RIGHT TO SIPHO DUBE ROAD, LEFT TO MBUSO SHANGASE ROAD, RIGHT TO GUGU NGUBANE STREET, LEFT TO UNNAMED ROAD, LEFT TO UNNAMED ROAD, LEFT TO UNNAMED ROAD, LEFT TO WEST, RIGHT TO MS, LEFT TO SHEPSTONE ROAD, RIGHT TO CROMPTON ROAD, RIGHT TO JOSIAH GUMEDE, INTO HENRY PENNINGTON ROAD, BECOMES RICHMOND ROAD, LEFT TO ANDERSON, RIGHT TO KINGS ROAD, INTO RANK NO.149 IN PINETOWN NEXT TO CHICKEN LICKEN AND RETURN ON THE SAME ROUTE.

ALTERNATIVE ROUTE TO PINETOWN

FROM EMTSHEBENI TAXI RANK LEFT TO M25, PICK UP PASSENGERS, LEFT TO ANATORIA, PICK UP PASSENGERS, RIGHT TO XOLANI MNGADI, PICK UP PASSENGERS, RIGHT TO JABU BLOSE, RIGHT TO PAT MARSHALL, AND RETURN BACK ON PAT MARSHALL, LEFT TO MACHWANE MZIMELA ROAD, RIGHT TO MADALA NJIYELA ROAD, RIGHT TO WHITE CITY, PASS RAMA TUCK SHOP, LEFT TO MACHWANE MZIMELA ROAD, RIGHT TO UNNAMED ROAD AGAIN, RETURN BACK ON UNNAMED ROAD IN WHITE CITY, LEFT TO UNNAMED ROAD, LEFT TO BEN MGOBHOZI CLOSE, LEFT TO MACHWANE MZIMELA ROAD, RIGHT TO SIPHO DUBE ROAD, LEFT TO MBUSO SHANGASE ROAD, RIGHT TO GUGU NGUBANE STREET, LEFT TO UNNAMED ROAD, LEFT TO UNNAMED ROAD, AGAIN, LEFT TO M25, PICK UP PASSENGERS, RIGHT TO JOIN N2, OFFRAMP TO M19, OFFRAMP TO ST. JOHNS AVENUE, RIGHT TO JOSIAH GUMEDE, RIGHT TO ALEXANDRA ROAD, SET DOWN PASSENGERS, RIGHT TO TRAFFORD ROAD, INTO HENRY PENNINGTON ROAD, BECOMES RICHMOND ROAD, LEFT TO ANDERSON, RIGHT TO KINGS ROAD, INTO RANK NO. 149 IN PINETOWN NEXT TO CHICKEN LICKEN AND RETURN ON THE SAME ROUTE.



LGKZNG17-2019-JUL

REGION: ALL

1) Application Number: APP0109039

3) Applicant: ZT MAFULEKA ID NO. 6302100494081

Association: INANDA TAXI OWNERS ASSOCIATION

5) Existing Licence Holder: NOT APPLICABLE

ID NO. NOT APPLICABLE

7) Type of application: ADD AUTHORISATIONS/ROUTES

9) Vehicle Type: MINIBUS

11) Region: GREATER NORTH

2) Gazette Number: LGKZNG17-2019-JUL

4) Applicant Address: 46530 STOP8 INANDA 4340

6) Existing Licence Holder Address: NOT APPLICABLE

8) Operating Licence Number: LGKZN1403001226

10) 1 X 15 (SEATED) + 0 (STANDING)

12.1 KZPRERC2716866 - EMTSHEBHENI/BHAMBAYI TO PINETOWN

FROM EMTSHEBENI TAXI RANK LEFT TO M25, PICK UP PASSENGERS, LEFT TO ANATORIA, PICK UP PASSENGERS, RIGHT TO XOLANI MNGADI, PICK UP PASSENGERS, RIGHT TO JABU BLOSE, RIGHT TO PAT MARSHALL, AND RETURN BACK ON PAT MARSHALL, LEFT TO MACHWANE MZIMELA ROAD, RIGHT TO MAINTELA ROAD, RIGHT TO WINTEL CITY, PASS RAMA TUCK SHOP, LEFT TO MACHWANE MZIMELA ROAD, RIGHT TO UNNAMED ROAD, RIGHT TO UNNAMED ROAD AGAIN, RETURN BACK ON UNNAMED ROAD IN WHITE CITY, LEFT TO UNNAMED ROAD, LEFT TO BEN MGOBHOZI CLOSE, LEFT TO MACHWANE MZIMELA ROAD, RIGHT TO SIPHO DUBE ROAD, LEFT TO MBUSO SHANGASE ROAD, RIGHT TO GUGU NGUBANE STREET, LEFT TO UNNAMED ROAD, LEFT TO UNNAMED ROAD, LEFT TO M25, RIGHT TO M5, LEFT TO SHEPSTONE ROAD, RIGHT TO CROMPTON ROAD, RIGHT TO JOSIAH GUMEDE, INTO HENRY PENNINGTON ROAD, BECOMES RICHMOND ROAD, LEFT TO ANDERSON, RIGHT TO KINGS ROAD, INTO RANK NO.149 IN PINETOWN NEXT TO CHICKEN LICKEN AND RETURN ON THE SAME ROUTE.

ALTERNATIVE ROUTE TO PINETOWN

FROM EMTSHEBENI TAXI RANK LEFT TO M25, PICK UP PASSENGERS, LEFT TO ANATORIA, PICK UP PASSENGERS, RIGHT TO XOLANI MNGADI, PICK UP PASSENGERS, RIGHT TO JABU BLOSE, RIGHT TO PAT MARSHALL, AND RETURN BACK ON PAT MARSHALL, LEFT TO MACHWANE MZIMELA ROAD, RIGHT TO MADALA NJIYELA ROAD, RIGHT TO WHITE CITY, PASS RAMA TUCK SHOP, LEFT TO MACHWANE MZIMELA ROAD, RIGHT TO UNNAMED ROAD, RIGHT TO UNNAMED ROAD, RIGHT TO UNNAMED ROAD, LEFT TO BEN MGOBHOZI CLOSE, LEFT TO MACHWANE MZIMELA ROAD, RIGHT TO SIPHO DUBE ROAD, LEFT TO MBUSO SHANGASE ROAD, RIGHT TO GUD NGUBANE STREET, LEFT TO UNNAMED ROAD, LEFT TO UNNAMED ROAD, LEFT TO M25, PICK UP PASSENGERS, RIGHT TO JOIN N2, OFFRAMP TO M19, OFFRAMP TO ST. JOHNS AVENUE, RIGHT TO JOSIAH GUMEDE, RIGHT TO ALEXANDRA ROAD, SET DOWN PASSENGERS, RIGHT TO TRAFFORD ROAD, INTO HENRY PENNINGTON ROAD, BECOMES RICHMOND ROAD, LEFT TO ANDERSON, RIGHT TO KINGS ROAD, INTO RANK NO. 149 IN PINETOWN NEXT TO CHICKEN LICKEN AND RETURN ON THE SAME ROUTE.



LGKZNG17-2019-JUL

REGION: ALL

Application Number: APP0110314 1)

Applicant: SA SINDANE 3) ID NO. 5508275658083

Association: INANDA TAXI OWNERS ASSOCIATION

Gazette Number: LGKZNG17-2019-JUL 2)

Applicant Address: 4) 7 DOUGLAS RD **DURBAN NORTH** KWA-ZULU NATAL

4051

Existing Licence Holder Address: 6)

NOT APPLICABLE

Existing Licence Holder: NOT APPLICABLE 5)

ID NO. NOT APPLICABLE

Operating Licence Number: LGKZN1403000516 8)

1 X 15 (SEATED) + 0 (STANDING) 10)

Type of application: ADD AUTHORISATIONS/ROUTES 7)

Vehicle Type: MINIBUS 9) 11) Region: GREATER NORTH

KZPRERC2716866 - EMTSHERHENI/BHAMBAYI TO PINETOWN 12.1

> FROM EMTSHEBENI TAXI RANK LEFT TO M25, PICK UP PASSENGERS, LEFT TO ANATORIA, PICK UP PASSENGERS, RIGHT TO XOLANI MNGADI, PICK UP PASSENGERS, RIGHT TO JABU BLOSE, RIGHT TO PAT MARSHALL, AND RETURN BACK ON PAT MARSHALL, LEFT TO MACHWANE MZIMELA ROAD, RIGHT TO MADALA NJIYELA ROAD, RIGHT TO WHITE CITY, PASS RAMA TUCK SHOP, LEFT TO MACHWANE MZIMELA ROAD, RIGHT TO UNNAMED ROAD, RIGHT TO UNNAMED ROAD, REFT TO BEN MGOBHOZI CLOSE, LEFT TO MACHWANE MZIMELA ROAD, RIGHT TO BEN MGOBHOZI CLOSE, LEFT TO MACHWANE MZIMELA ROAD, RIGHT TO GUIGU NGUBANE STREET, LEFT TO UNNAMED ROAD, LEFT TO UNNAMED ROAD, LEFT TO WIND SHOP STREET, LEFT TO UNNAMED ROAD, LEFT TO WIND ROAD, RIGHT TO GUIGU NGUBANE STREET, LEFT TO UNNAMED ROAD, LEFT TO WIND ROAD, RIGHT TO CROMPTON ROAD, RIGHT TO JOSIAH GUMEDDE, INTO HENRY PENNINGTON ROAD, BECOMES RICHMOND ROAD, LEFT TO ANDERSON, RIGHT TO KINGS ROAD, INTO RANK NO.149 IN PINETOWN NEXT TO CHICKEN LICKEN AND RETURN ON THE SAME ROUTE.

ALTERNATIVE ROUTE TO PINETOWN

FROM EMTSHEBENI TAXI RANK LEFT TO M25, PICK UP PASSENGERS, LEFT TO ANATORIA, PICK UP PASSENGERS, RIGHT TO XOLANI MNGADI, PICK UP FROM EMTSHEBENI TAXI RANK LEFT TO M25, PICK UP PASSENGERS, LEFT TO ANATORIA, PICK UP PASSENGERS, RIGHT TO XOLANI MNGADI, PICK UP PASSENGERS, RIGHT TO JABU BLOSE, RIGHT TO PAT MARSHALL, AND RETURN BACK ON PAT MARSHALL, LEFT TO MACHWANE MZIMELA ROAD, RIGHT TO MADALA NJIYELA ROAD, RIGHT TO UNNAMED ROAD, RIGHT TO UNNAMED ROAD, RIGHT TO UNNAMED ROAD, RIGHT TO UNNAMED ROAD AGAIN, RETURN BACK ON UNNAMED ROAD IN WHITE CITY, LEFT TO UNNAMED ROAD, LEFT TO BEN MGOBHOZI CLOSE, LEFT TO MACHWANE MZIMELA ROAD, RIGHT TO SIPHO DUBE ROAD, LEFT TO MBUSO SHANGASE ROAD, RIGHT TO GUGU NGUBANE STREET, LEFT TO UNNAMED ROAD, LEFT TO UNNAMED ROAD, LEFT TO UNNAMED ROAD, LEFT TO M25, PICK UP PASSENGERS, RIGHT TO JOIN NZ, OFFRAMP TO M19, OFFRAMP TO ST. JOHNS AVENUE, RIGHT TO JOSIAH GUMEDE, RIGHT TO ALEXANDRA ROAD, SET DOWN PASSENGERS, RIGHT TO TRAFFORD ROAD, INTO HENRY PENNINGTON ROAD, BECOMES RICHMOND ROAD, LEFT TO ANDERSON, RIGHT TO KINGS ROAD, INTO RANK NO.149 IN PINETOWN NEXT TO CHICKEN LICKEN AND PETILIPS ON THE SAME POULTE. LICKEN AND RETURN ON THE SAME ROUTE.



LGKZNG17-2019-JUL

REGION: ALL

Gazette Number: LGKZNG17-2019-JUL

Application Number: APP0110367 1)

3) Applicant: SR THABEDE ID NO. 5807210809086

5)

Association: INANDA TAXI OWNERS ASSOCIATION

4) 13 GRANITE GROVE

Applicant Address DURBAN NORTH KWAZULU-NATAL

4051

2)

Existing Licence Holder Address: 6)

NOT APPLICABLE

7) Type of application: ADD AUTHORISATIONS/ROUTES

Existing Licence Holder: NOT APPLICABLE

Vehicle Type: MINIBUS 9١

ID NO. NOT APPLICABLE

Operating Licence Number: LGKZN1403001171 8)

1 X 15 (SEATED) + 0 (STANDING) 10)

Region: GREATER NORTH 11)

12.1 KZPRERC2716866 - EMTSHERHENI/BHAMBAYI TO PINETOWN

FROM EMTSHEBENI TAXI RANK LEFT TO M25, PICK UP PASSENGERS, LEFT TO ANATORIA, PICK UP PASSENGERS, RIGHT TO XOLANI MNGADI, PICK UP PASSENGERS, RIGHT TO JABU BLOSE, RIGHT TO PAT MARSHALL, AND RETURN BACK ON PAT MARSHALL, LEFT TO MACHWANE MZIMELA ROAD, RIGHT TO MADALA NJIYELA ROAD, RIGHT TO WHITE CITY, PASS RAMA TUCK SHOP, LEFT TO MACHWANE MZIMELA ROAD, RIGHT TO UNNAMED ROAD, RIGHT TO UNNAMED ROAD AGAIN, RETURN BACK ON UNNAMED ROAD IN WHITE CITY, LEFT TO UNNAMED ROAD, LEFT TO BEN MGOBHOZI CLOSE, LEFT TO MACHWANE MZIMELA ROAD, RIGHT TO SIPHO DUBE ROAD, LEFT TO MUSUS OS HANGASE ROAD, RIGHT TO GUIGU NGUBANE STREET, LEFT TO UNNAMED ROAD, LEFT TO MOST, RIGHT TO M5, RIGHT TO SHEPSTONE ROAD, RIGHT TO CROMPTON ROAD, RIGHT TO JOSIAH GUMEDE, INTO HENRY PENNINGTON ROAD, BECOMES RICHMOND ROAD, LEFT TO ANDERSON, RIGHT TO KINGS ROAD, INTO RANK NO.149 IN PINETOWN NEXT TO CHICKEN LICKEN AND RETURN ON THE SAME ROUTE.

ALTERNATIVE ROUTE TO PINETOWN

FROM EMTSHEBENI TAXI RANK LEFT TO M25, PICK UP PASSENGERS, LEFT TO ANATORIA, PICK UP PASSENGERS, RIGHT TO XOLANI MNGADI, PICK UP FROM EMTSHEBENI TAXI RANK LEFT TO M25, PICK UP PASSENGERS, LEFT TO ANATORIA, PICK UP PASSENGERS, RIGHT TO XOLANI MNGADI, PICK UP PASSENGERS, RIGHT TO JABU BLOSE, RIGHT TO PAT MARSHALL, AND RETURN BACK ON PAT MARSHALL, LEFT TO MACHWANE MZIMELA ROAD, RIGHT TO MADALA NJIYELA ROAD, RIGHT TO WHITE CITY, PASS RAMA TUCK SHOP, LEFT TO MACHWANE MZIMELA ROAD, RIGHT TO UNNAMED ROAD, RIGHT TO UNNAMED ROAD AGAIN, RETURN BACK ON UNNAMED ROAD IN WHITE CITY, LEFT TO UNNAMED ROAD, LEFT TO BEN MGOBHOZI CLOSE, LEFT TO MACHWANE MZIMELA ROAD, RIGHT TO SIPHO DUBE ROAD, LEFT TO MBUSO SHANGASE ROAD, RIGHT TO GUGU NGUBANE STREET, LEFT TO UNNAMED ROAD, LEFT TO UNNAMED ROAD, LEFT TO WAS PICK UP PASSENGERS, RIGHT TO JOIN NZ, OFFRAMP TO M19, OFFRAMP TO ST. JOHNS AVENUE, RIGHT TO JOSIAH GUMEDE, RIGHT TO ALEXANDRA ROAD, SET DOWN PASSENGERS, RIGHT TO TRAFFORD ROAD, INTO HENRY PENNINGTON ROAD, BECOMES RICHMOND ROAD, LEFT TO ANDERSON, RIGHT TO KINGS ROAD, INTO RANK NO. 149 IN PINETOWN NEXT TO CHICKEN LICKEN AND RETURN ON THE SAME POULTE. LICKEN AND RETURN ON THE SAME ROUTE.



LGKZNG17-2019-JUL

REGION: ALL

Application Number: APP0110407 1)

Applicant: NO MKHWANAZI 3) ID NO. 6212215779088

ID NO. NOT APPLICABLE

Association: INANDA TAXI OWNERS ASSOCIATION

Existing Licence Holder: NOT APPLICABLE

Type of application: ADD AUTHORISATIONS/ROUTES 7)

Vehicle Type: MINIBUS 9)

5)

11) Region: GREATER NORTH

Gazette Number: LGKZNG17-2019-JUL 2)

4) **Applicant Address:** 470 ANNET DRIVE **RESERVOIR HILLS DURBAN** 4091

Existing Licence Holder Address: 6) **NOT APPLICABLE**

Operating Licence Number: LGKZN1403000723 8)

1 X 15 (SEATED) + 0 (STANDING) 10)

12.1 KZPRERC2716866 - EMTSHERHENI/RHAMBAYI TO PINETOWN

> FROM EMTSHEBENI TAXI RANK LEFT TO M25, PICK UP PASSENGERS, LEFT TO ANATORIA, PICK UP PASSENGERS, RIGHT TO XOLANI MNGADI, PICK UP PASSENGERS, RIGHT TO JABU BLOSE, RIGHT TO PAT MARSHALL, AND RETURN BACK ON PAT MARSHALL, LEFT TO MACHWANE MZIMELA ROAD, RIGHT TO MADALA NJIYELA ROAD, RIGHT TO WHITE CITY, PASS RAMA TUCK SHOP, LEFT TO MACHWANE MZIMELA ROAD, RIGHT TO UNNAMED ROAD, RIGHT TO UNNAMED ROAD, REFT TO BEN MGOBHOZI CLOSE, LEFT TO MACHWANE MZIMELA ROAD, RIGHT TO BEN MGOBHOZI CLOSE, LEFT TO MACHWANE MZIMELA ROAD, RIGHT TO GUIGU NGUBANE STREET, LEFT TO UNNAMED ROAD, LEFT TO UNNAMED ROAD, LEFT TO WIND SHOP STREET, LEFT TO UNNAMED ROAD, LEFT TO WIND ROAD, RIGHT TO GUIGU NGUBANE STREET, LEFT TO UNNAMED ROAD, LEFT TO WIND ROAD, RIGHT TO CROMPTON ROAD, RIGHT TO JOSIAH GUMEDDE, INTO HENRY PENNINGTON ROAD, BECOMES RICHMOND ROAD, LEFT TO ANDERSON, RIGHT TO KINGS ROAD, INTO RANK NO.149 IN PINETOWN NEXT TO CHICKEN LICKEN AND RETURN ON THE SAME ROUTE.

ALTERNATIVE ROUTE TO PINETOWN

FROM EMTSHEBENI TAXI RANK LEFT TO M25, PICK UP PASSENGERS, LEFT TO ANATORIA, PICK UP PASSENGERS, RIGHT TO XOLANI MNGADI, PICK UP FROM EMTSHEBENI TAXI RANK LEFT TO M25, PICK UP PASSENGERS, LEFT TO ANATORIA, PICK UP PASSENGERS, RIGHT TO XOLANI MNGADI, PICK UP PASSENGERS, RIGHT TO JABU BLOSE, RIGHT TO PAT MARSHALL, AND RETURN BACK ON PAT MARSHALL, LEFT TO MACHWANE MZIMELA ROAD, RIGHT TO MADALA NJIYELA ROAD, RIGHT TO UNNAMED ROAD, RIGHT TO UNNAMED ROAD, RIGHT TO UNNAMED ROAD, RIGHT TO UNNAMED ROAD AGAIN, RETURN BACK ON UNNAMED ROAD IN WHITE CITY, LEFT TO UNNAMED ROAD, LEFT TO BEN MGOBHOZI CLOSE, LEFT TO MACHWANE MZIMELA ROAD, RIGHT TO SIPHO DUBE ROAD, LEFT TO MBUSO SHANGASE ROAD, RIGHT TO GUGU NGUBANE STREET, LEFT TO UNNAMED ROAD, LEFT TO UNNAMED ROAD, LEFT TO UNNAMED ROAD, LEFT TO M25, PICK UP PASSENGERS, RIGHT TO JOIN NZ, OFFRAMP TO M19, OFFRAMP TO ST. JOHNS AVENUE, RIGHT TO JOSIAH GUMEDE, RIGHT TO ALEXANDRA ROAD, SET DOWN PASSENGERS, RIGHT TO TRAFFORD ROAD, INTO HENRY PENNINGTON ROAD, BECOMES RICHMOND ROAD, LEFT TO ANDERSON, RIGHT TO KINGS ROAD, INTO RANK NO.149 IN PINETOWN NEXT TO CHICKEN LICKEN AND PETILIPS ON THE SAME POULTE. LICKEN AND RETURN ON THE SAME ROUTE.



LGKZNG17-2019-JUL

REGION: ALL

Application Number: APP0110941 1)

Applicant: GM MEA ID NO. 6910065250080 3)

Association: NOT AVAILABLE

Existing Licence Holder: NOT APPLICABLE **ID NO.** NOT APPLICABLE 5)

Type of application: CONVERSION (LTPS TO LEGITI-MATE) 7)

Vehicle Type: MOTORCAR 9)

11) Region: UMGUNGUNDLOVU

Gazette Number: LGKZNG17-2019-JUL 2)

Applicant Address: 14 KRISHNAN ROAD 4) NORTHDALE PIETRMARITZBURG 3201

Existing Licence Holder Address: NOT APPLICABLE 6)

Operating Licence Number: 1325795 8)

1 X 4 (SEATED) + 0 (STANDING) 10)

12.1 KZPRERC2778851 - FROM 14 KRISHNAN ROAD AT PIETERMARITZBURG TO POINTS WITHIN A RADIUS OF 50 (FIFTY) KILOMETERES THEREFROM AND



LGKZNG17-2019-JUL

REGION: ALL

Application Number: APP0112552

Applicant: ME MTOLO 3) ID NO. 7212055738086 Association: NOT AVAILABLE

5)

Gazette Number: LGKZNG17-2019-JUL 2)

4) Applicant Address: RICHMOND KWAZULU-NATAL

Existing Licence Holder: NOT APPLICABLE **ID NO.** NOT APPLICABLE **Existing Licence Holder Address:** NOT APPLICABLE 6)

Type of application: NEW OPERATING LICENCE 7)

Operating Licence Number: NOTAVAILABLE 8)

Vehicle Type: OTHER 9)

1 X 0 (SEATED) 10)

11) Region: UMGUNGUNDLOVU

KZPRERC2790268 - SCHOLARS AND THEIR PERSONAL EFFECTS:

KZPRERCZ790268 - SCHOLARS AND THEIR PERSONAL EFFECTS:
76 FIELDEN STREET, RICHMOND TO RUSSELL GIRLS HIGH SCHOOL
FROM 76 FIELDEN STREET, RICHMOND, TURN LEFT ON TO BENJAMIN STREET, HEAD WEST ON SHEPSTONE STREET TOWARDS CHILLEY STREET,
TURN LEFT TO HELLA HELLA ROAD, TURN LEFT TO NDALENI RINGINI, PICK UP FROM RINGINI NDALENI COME DOWN STRAIGHT TO JUNCTION CIRCLE
AND PICK SMOZOMENI TAKE LOCAL ROAD, PICK UP AT HOUSE NO.1129, PICK UP AT HOUSE NO.1174, PICK UP AT HOUSE NO.1239, TAKE LOCAL ROAD
TO NDALENI AREA AND PICK UP AT HOUSE NO.2274, PICKUP AT HOUSE NO.1190, PICK UP AT HOUSE NO.1871 AND PICK UP AT HOUSE NO.1972 AND
DRIVE TO BLACKWOOD FARM GATE AND PICK UP, TAKE LOCAL ROAD TO WOODLANDS FARM AND PICK UP AT THE GATE. FROM CHILLEY STREET,
PROCEED TO DURBAN ROAD AND TURN LEFT TOWARDS 766 FOR 35KM, DROP OFF AT GIRLS HIGH SCHOOL, TURN LEFT TO COLLEGE ROAD, DROP
OFF CHILDREN AT NO.51 COLLEGE ROAD, PIETERMARITZBURG, PROCEED TO PRINCESS ELIZABETH DRIVE, TURN LEFT ON TO ALEXANDER ROAD, DROP OFF CHILDREN, PROCEED AND JOIN CHIEF ALBED LUTHULI STREET, TURN LEFT ON LOOP STREET, JOIN CHAPEL STREET AND DROP CHILDREN AT CORNER OF PIETERMARITZ STREET AND CHAPEL STREET AT RUSSELL GIRLS HIGH SCHOOL AND PROCEED TO THE HOLDING AREA AT THE CORNER OF PIETERMARITZ ST AND WEST STREET.

FROM 14:30 PM DRIVE STRAIGHT TO RUSSELL GIRLS HIGH SCHOOL TO PICK UP CHILDREN AND USE THE SAME ROUTE YOU USED IN THE MORNING TO PICK UP SCHOLARS BACK TO THEIR HOMES IN RICHMOND.



LGKZNG17-2019-JUL

REGION: ALL

Application Number: APP0112734 1)

3) Applicant: ☐ K2014018605 SOUTH AFRICA ID NO. 2014/018605/07

Association: NOT AVAILABLE

Existing Licence Holder: NOT APPLICABLE 5)

ID NO. NOT APPLICABLE

Gazette Number: LGKZNG17-2019-JUL 2)

Applicant Address: 4) PO BOX 111

JOZINI 3969

Existing Licence Holder Address: 6)

NOT APPLICABLE

Type of application: NEW OPERATING LICENCE 7)

9) Vehicle Type: BUS 10)

8)

1 X 65 (SEATED) + 27 (STANDING)

Operating Licence Number: 1324976

Region: UMKHANYAKUDE 11)

KZPRERC2789288 - VARIOUS BUS ROUTES – ZNT 1129 – K2014018605 SOUTH AFRICA T/A MBEKI TRANSPORT (PTY) LTD ROUTE DESCRIPTION 12.1

ROUTE 1C

THE CONVEYANCE OF PASSENGERS WITH THEIR PERSONAL EFFECTS, FROM INGUAVUMA VILLAGE VIA ESIHLANGWENI TO JOZINI AND RETURN. FORWARD JOURNEY:

FORWARD JOURNEY:
FROM THE INGWAVUMA VILLAGE TERMINAL POINT, SITUATED ON ROAD443, (ZM474) IN THE MAGISTERIAL DISTRICT OF INGWAVUMA, PROCEED ALONG ROAD 443 (ZM474) WHICH BECOMES ROAD D1839 (ZD 1839), PROCEED ALONG ROAD D 1839 (ZD1839) TO JUNCTION WITH ROAD D1837 (ZD1837). TURN LEFT INTO AND PROCEED ALONG ROAD D 1837 (ZD1837) TO JUNCTION WITH ROAD D 1838 (ZD 1838). TURN LEFT INTO AND PROCEED ALONG ROAD D 1838 (ZD1838) TO THE MTHONJENI TERMINAL POINT. FROM MTHONJENI TERMINAL POINT RETURN ALONG ROAD D1838 (ZD 1838) TO THE JUNCTION WITH ROAD D1837 (ZD 1837). TURN LEFT INTO AND PROCEED ALONG ROAD D1837 (ZD 1837). TURN LEFT INTO AND PROCEED ALONG ROAD D1838 (ZD 1838) TO JUNCTION WITH ROAD D 850 (ZM 472). TURN RIGHT INTO AND PROCEED ALONG ROAD D850 (ZM 472) TO JUNCTION WITH ROAD 522. TURN RIGHT AND PROCEED ALONG ROAD 522 TO JOZINI TERMINAL POINT, IN THE JOZINI VILLAGE, MAGISTERIAL DISTRICT OF UBOMBO. RETURN JOURNEY

THE RETURN JOURNEY WILL BE UNDERTAKEN IN THE REVERSE DIRECTION OF THE FORWARD JOURNEY.

ROUTE 1D

THE CONVEYANCE OF PASSENGERS WITH THEIR PERSONAL EFFECTS, FROM INGWAVUMA VILLAGE VIA ESIHLANGWENI TO KWAJOHN AND RETURN. FORWARD JOURNEY:

FORM THE INGWAVUMA VILLAGE TERMINAL POINT, SITUATED ON ROAD443 (ZM 474) IN THE MAGISTERIAL DISTRICT OF INGWAVUMA, PROCEED ALONG ROAD 443 (ZM 474) WHICH BECOMES ROAD D 1839 (ZD 1839), PROCEED ALONG ROAD D 1839 (ZD 1839) TO JUNCTION WITH ROAD D 1837 (ZD 1837). TURN LEFT INTO AND PROCEED ALONG ROAD D 1837 (ZD 1837) TO JUNCTION WITH ROAD D 1839 (ZD 1838). TURN LEFT INTO AND PROCEED ALONG ROAD D 1838 (ZD 1838) VIA MTHONJENI TO KWAJOHN TERMINAL POINT. RETURN JOURNEY:

THE RETURN JOURNEY WILL BE UNDERTAKEN IN THE REVERSE DIRECTION OF THE FORWARD JOURNEY.

THE CONVEYANCE OF PASSENGERS WITH THEIR PERSONAL EFFECTS. FROM BIVA VIA JOZININ TO PONGOLA AND RETURN.

FROM BIVAL TERMINAL POINT SITUATED ON ROAD D21, IN THE MAGISTERIAL DISTRICT OF UBOMBO, PROCEED ALONG ROAD D21 TO JUNCTION WITH FROM BIVAL TERMINAL POINT STIDATED ON ROAD LZT, IN THE MAGISTERIAL DISTRICT OF USOMORD, PROCEED ALONG ROAD LZT TO JUNCTION WITH ROAD D9. TURN LEFT INTO AND PROCEED ALONG ROAD D9 TO THE JUNCTION WITH ROAD 449 (ZM465). TURN RIGHT INTO AND PROCEED ALONG ROAD 522 TO THE JUNCTION WITH THE NZ. TURN RIGHT INTO AND PROCEED ALONG THE JUNCTION WITH THE NZ. TURN RIGHT INTO AND PROCEED ALONG THE NZ TO THE JUNCTION WITH NAUDE STREET IN PONGOLA. TURN RIGHT INTO AND PROCEED ALONG NAUDE STREET TO JUNCTION WITH JAN MIELIE STREET. TURN LEFT INTO AND PROCEED ALONG JAN MIELIE STREET TO PONGOLA TERMINAL POINT IN PONGOLA, MAGISTERIAL DISTRICT OF PIET RETIEF.

THE RETURN JOURNEY WILL BE UNDERTAKEN IN THE REVERSE DIRECTION OF THE FORWARD JOURNEY.



LGKZNG17-2019-JUL

REGION: ALL

Application Number: APP0112737 1)

3) Applicant:

K2014018605 SOUTH AFRICA ID NO. 2014/018605/07

Association: NOT AVAILABLE

Existing Licence Holder: NOT APPLICABLE 5)

ID NO. NOT APPLICABLE

Gazette Number: LGKZNG17-2019-JUL 2)

4) Applicant Address:

PO BOX 111 JOZINI

KWAZULU-NATAL

3969

Existing Licence Holder Address: 6)

NOT APPLICABLE

Type of application: NEW OPERATING LICENCE 7)

Vehicle Type: BUS 9)

11) Region: UMKHANYAKUDE

Operating Licence Number: 1324979 8)

1 X 64 (SEATED) + 21 (STANDING) 10)

KZPRERC2789288 - VARIOUS BUS ROUTES - ZNT 1129 - K2014018605 SOUTH AFRICA T/A MBEKI TRANSPORT (PTY) LTD 12.1

ROUTE 1C

THE CONVEYANCE OF PASSENGERS WITH THEIR PERSONAL EFFECTS, FROM INGUAVUMA VILLAGE VIA ESIHLANGWENI TO JOZINI AND RETURN.

FROM THE INGWAVUMA VILLAGE TERMINAL POINT, SITUATED ON ROAD443, (ZM474) IN THE MAGISTERIAL DISTRICT OF INGWAVUMA, PROCEED FROM THE INGWAVUMA VILLAGE TERMINAL POINT, STI UATED ON ROAD433, (2M474) IN THE MAGISTERIAL DISTRICT OF INGWAVUMA, PROCEED ALONG ROAD 443 (ZM474) WHICH BECOMES ROAD D1839, PROCEED ALONG ROAD D 1839 (ZD 1839) TO JUNCTION WITH ROAD D1837 (ZD 1839). TURN LEFT INTO AND PROCEED ALONG ROAD D 1839 (ZD 1838). TURN LEFT INTO AND PROCEED ALONG ROAD D 1838 (ZD 1838). TURN LEFT INTO AND PROCEED ALONG ROAD D 1838 (ZD 1838) TO THE MITHONJENI TERMINAL POINT. FROM MITHONJENI TERMINAL POINT RETURN ALONG ROAD D1838 (ZD 1838) TO THE JUNCTION WITH ROAD D1837 (ZD 1837). TURN LEFT INTO AND PROCEED ALONG ROAD D1837 (ZD 1837). TURN LEFT INTO AND PROCEED ALONG ROAD D1837 (ZD 1837) TO JUNCTION WITH ROAD 522. TURN RIGHT AND PROCEED ALONG ROAD D850 (ZM 472). TURN RIGHT INTO AND PROCEED ALONG ROAD D850 (ZM 472). JOZINI TERMINAL POINT, IN THE JOZINI VILLAGE, MAGISTERIAL DISTRICT OF UBOMBO.
RETURN JOURNEY:
THE RETURN JOURNEY WILL BE UNDERTAKEN IN THE REVERSE DIRECTION OF THE FORWARD JOURNEY.

THE CONVEYANCE OF PASSENGERS WITH THEIR PERSONAL EFFECTS, FROM INGWAVUMA VILLAGE VIA ESIHLANGWENI TO KWAJOHN AND RETURN.

FORWARD JOURNEY: FROM THE INGWAVUMA VILLAGE TERMINAL POINT, SITUATED ON ROAD43 (ZM 474) IN THE MAGISTERIAL DISTRICT OF INGWAVUMA, PROCEED ALONG ROAD 443 (ZM 474) WHICH BECOMES ROAD D 1839 (ZD 1839) FOROCEED ALONG ROAD D 1839 (ZD 1839) TO JUNCTION WITH ROAD D 1837 (ZD 1839). TURN LEFT INTO AND PROCEED ALONG ROAD D 1839 (ZD 1838). TURN LEFT INTO AND PROCEED ALONG ROAD D 1839 (ZD 1838). TURN LEFT INTO AND PROCEED ALONG ROAD D 1839 (ZD 1838) VIA MTHONJENI TO KWAJOHN TERMINAL POINT.

THE RETURN JOURNEY WILL BE UNDERTAKEN IN THE REVERSE DIRECTION OF THE FORWARD JOURNEY.

ROUTE 10 THE CONVEYANCE OF PASSENGERS WITH THEIR PERSONAL EFFECTS, FROM BIVA VIA JOZININ TO PONGOLA AND RETURN.

FORWARD JOURNEY: FROM BIVAL TERMINAL POINT SITUATED ON ROAD 121, IN THE MAGISTERIAL DISTRICT OF UBOMBO, PROCEED ALONG ROAD 121 TO JUNCTION WITH FRUM BIVAL LEMMINAL PUINT SITUATED ON ROAD D21, IN THE MAGISTERIAL DISTRICT OF UBOMBO, PROCEED ALONG ROAD D21 TO JUNCTION WITH ROAD D9. TURN LEFT INTO AND PROCEED ALONG ROAD D2 TO THE JUNCTION WITH ROAD 449 (ZM465). TURN RIGHT INTO AND PROCEED ALONG ROAD 522 TO THE JUNCTION WITH ROAD 522. TURN LEFT INTO AND PROCEED ALONG ROAD 522 TO THE JUNCTION WITH THE N2. TURN RIGHT INTO AND PROCEED ALONG THE N2 TO THE JUNCTION WITH NAUDE STREET IN PONGOLA. TURN RIGHT INTO AND PROCEED ALONG NAUDE STREET TO JUNCTION WITH JAN MIELIE STREET. TURN LEFT INTO AND PROCEED ALONG JAN MIELIE STREET TO PONGOLA TERMINAL POINT IN PONGOLA, MAGISTERIAL DISTRICT OF PIET RETIEF.

RETURN JOURNEY:

THE RETURN JOURNEY WILL BE UNDERTAKEN IN THE REVERSE DIRECTION OF THE FORWARD JOURNEY.



LGKZNG17-2019-JUL

REGION: ALL

Application Number: APP0113009 1)

Applicant: MH RADEBE 3) ID NO. 7707255398086

Association: NEWLANDS-WEST TAXI ASSOCIATION

Existing Licence Holder: ZM KHOZA 5)

ID NO. 5812215715080

Gazette Number: LGKZNG17-2019-JUL 2)

4) Applicant Address: 89 CLAMPDENE RD **NEWLANDS WEST** 4037

Existing Licence Holder Address: 6)

43 HAWKRICH CLOSE NEWLANDS WEST **KWA-ZULU NATAL** 4037

Operating Licence Number: LGKZN1403000843 8)

1 X 15 (SEATED) + 0 (STANDING) 10)

Vehicle Type: MINIBUS 91

Region: GREATER NORTH 11)

7)

2206LA21004R00049138 - NEWLANDS WEST TO DURBAN METRO 12.1

2200LA2 1004R00049136 - NEWLANDS WEST 10 DURBAN METRO.
FROM NEWLANDS WEST B5, INTO CASTLEHILL DRIVE, LEFT INTO HILLDALE DRIVE, RIGHT INTO BRIARDALE DRIVE, RIGHT INTO INANDA ROAD, RIGHT INTO THE N2,ALONG INTO THE N3,ALONG THE N3 INTO BEREA NORTH, INTO OLD DUTCH ROAD, INTO ALICE STREET, AND PROCEED TO RANK NO69 ON ALICE STREET

12.2 2206LA21004R00049135 - NEWLANDS WEST TO DURBAN

Type of application: NORMAL TRANSFER

FROM NEWLANDS WEST/WESTRIDGE(NEWLANDS WEST)TO DURBAN TO ALL THE ROUTES WITHIN THE NEWLANDS WEST AREA INTO NEWLANDS WEST DRIVE RIGHT INTO INANDA ROAD (M21)AND ALONG ANY OF THE FOLLOWING ROUTES: I. RIGHT INTO THE Nº LEFT INTO UMGENI ROAD, RIGHT INTO ALPINE ROAD INTO BRICKFIELD ROAD LEFT INTO RAMSAY AVENUE, INTO BEREA ROAD NORTH INTO OLD DUTCH ROAD INTO ALICE STREET AND PROCEED TO RANK NO.69 ON ALICE STREET OR ALONG ALICE STREET RIGHT INTO SOLDIERS WAY, RIGHT INTO PINE STREET, RIGHT INTO FIELD STREET AND PROCEED TO THE TAXI STOP ON FIELD STREET.

(RESTRICTED FROM PICKING UP ON FORWARD LEG BETWEEN ALPINE ROAD AND BRICKFIELD ROAD) (RE RESTRICTED FROM SETTING DOWN ON RETURN LEG BETWEEN ALPINE AND BRICKFIELD ROAD).

II. RIGHT INTO THE N2 LEFT INTO UMGENI ROAD (M19) OR ALONG INANDA ROAD, INTO SEA COW ROAD, RIGHT INTO NORTH COAST ROAD, INTO UMGENI ROAD, SOLDIERS WAY, RIGHT INTO PINE STREET, RIGHT INTO FIELD STREET, AND PROCEED TO THE TAXI STOP ON FIELD STREET OR PROCEED ALONG FIELD STREET, LEFT INTO QUEEN STREET, RIGHT INTO RUSSEL STREET, RIGHT INTO ALICE STREET AND PROCEED TO RANK NOS.9 ON ALICE STREET.

(RESTRICTED FROM PICKING UP ON FORWARD LEG ALONG UMGENI ROAD. RE RESTRICTED FROM SETTING DOWN ON RETURN LEG ALONG UMGENI

ON THE RETURN TRIP TO NEWLANDS WEST, NO PASSENGERS MAY BE SET DOWN UNTIL REACHING NEWLANDS WEST DRIVE OR BRIARDALE DRIVE.

2206LA21004R00049136 - DURBAN TO NEWLANDS. 12.3

> FROM RANK NO.69 ALICE STREET, RIGHT INTO SOLDIERS WAY, RIGHT INTO LEOPOLD STREET, INTO CANONGATE ROAD, INTO THE NINTO THE N2,LEFT INTO THE M19 OFF RAMP, LEFT INTO INANDA ROAD, LEFT INTO NEWLANDS WEST DRIVE OR BRIARDALE DRIVE AND CONTINUE ALONG ANY OF THE NEWLANDS WEST ROUTE TO NEWLANDS/WESTRIDGE.

FROM THE TAXI STOP ON FIELD SREET, ALONG FIELD STREET, LEFT INTO LEOPOND STREET, INTO CANONGATE ROAD, INTO THE BINTO THE N2LEFT INTO THE M19 OFF RAMP LEFT INTO INANDA ROAD, LEFT INTO NEWLANDS WEST DRIVE OR BRIARDALE DRIVE AND CONTINUE ALONG ANY OF THE NEWLANDS WEST ROUTES TO NEWLANDS/WESTRIDGE.

ALTERNATIVELY.

FROM THE TAXI STOP ON FIELD STREET, ALONG FIELD STREET LEFT INTO LEOPOLD STREET, INTO CANONGATE ROAD, INTO 18, INTO N2, LEFT INTO THE M19 OFF – RAMP, LEFT INTO INANDA ROAD, LEFT INTO NEWLANDS WEST DRIVE.

OR

BRIARDALE DRIVE AND CONTINUE ALONG ANY OF THE NEWLANDS WEST ROUTES TO NEWLANDS WEST /WESTRIDGE.

FROM THE TAXI STOP ON FIELD STREET, ALONG FIELD STREET INTO ALBERT STREET, INTO UMGENI ROAD INTO NORTH COAST ROAD [INTO UMGENI ROAD (M19), RIGHT INTO THE N2 OFF - RAMP

INTO NORTH COAST ROAD, RIGHT INTO SEA COW LAKE ROAD, INTO INANDA ROAD AND PROCEED AS IN (1.3)

12.4

2206LA21004R00049137 - NEWLANDS WEST TO DURBAN METRO FROM NEWLANDS WEST (CASTLEHILL AREA/MILARINA DRIVE, VIA NEWLANDS WEST PARK REHABILITATION CENTRE(KHULULA HOUSING PROJECT),INTO BRIARDALE DRIVE, ALONG BRIARDALE DRIVE, RIGHT INTO INANDA ROAD, RIGHT INTO THE 1/2,INTO N3,INTO BEREA ROAD NORTH, INTO OLD DUTCH ROAD, INTO ALICE STREET AND PROCEED TO RANK NO69 ON ALICE STREET



LGKZNG17-2019-JUL

REGION: ALL

4	`	Application Number:	A DD0112020
7)	Application Number:	APPU113020

- 3) Applicant: MARINPINE TRANSPORT (PTY) LTD ID NO. 1970/014849/07
 Association: NOT AVAILABLE
- 5) Existing Licence Holder: NOT APPLICABLE ID NO. NOT APPLICABLE
- 7) Type of application: NEW OPERATING LICENCE
- 9) Vehicle Type: BUS
- 11) Region: DURBAN WEST

- 2) Gazette Number: LGKZNG17-2019-JUL
- 4) Applicant Address: PO BOX 386 PINETOWN 3600
- 6) Existing Licence Holder Address: NOT APPLICABLE
- 8) Operating Licence Number: NOTAVAILABLE
- 10) 1 X 64 (SEATED) + 8 (STANDING)

LGKZNG17-2019-JUL

REGION: ALL

12.1 KZPRERC2782673 - VARIOUS BUS ROUTES - MARINPINE TRANSPORT - UNIVERSITY ROUTES

MARINPINE TRANSPORT (PTY) LTD TRADING AS OLYMPIC BUS LINES

ACUTT; 251 ANTON LEMBEDE STREET – (BUSES TO TERMINATE IN ANTON LEMBEDE ONLY) ALONG ANTON LEMBEDE INTO KHUZIMPI SHEZI ROAD (WILLIAMS ROAD) INTO SYDNEY ROAD, RIGHT INTO RICK TURNER AVENUE, TURN RIGHT INTO PRINCESS ALICE AVENUE TO JUBILEE HALL BUS STOP HOWARD CAMPUS

HOWARD CAMPUS.

RETURN FROM HOWARD CAMPUS JUBILEE HALL VIA PRINCESS ALICE AVENUE INTO RICK TURNER, LEFT INTO UMBILO ROAD, RIGHT INTO BEREA ROAD INTO WEST STREET RIGHT INTO MAHATMA GANDHI ROAD RIGHT INTO ANTON LEMBEDE TO TERMINATE A'251 ANTON LEMBEDE.

ANCHOR / PARKLEIGH; 82 DIAKONIA STREET – TURN ONTO JOSEPH MDULI STREET, LEFT INTO ANTON LEMBEDE, STRAIGHT INTO KHUZIMPI SHEZI ROAD (WILLIAMS ROAD)INTO SYDNEY ROAD, RIGHT INTO RICK TURNER AVENUE, TURN RIGHT INTO PRINCESS ALICE AVENUE TO JUBILEE HALL BUS STOP, HOWARD CAMPUS.

RETURN FROM HOWARD CAMPUS JUBILEE HALL BUS STOP VIA PRINCESS ALICE LEFT INTO RICK TURNER, LEFT INTO UMBILO, INTO BEREA ROAD INTO WARWICK AVENUE RIGHT INTO ALICE STREET RIGHT INTO YUSUF DADOO RIGHT INTO ANTON LEMBEDE INTO DIAKONA STREET TO TERMINATE AT 82 DIAKONA STREET

AT 82 DIAKONA STREET.

COLONIAL; 330 DOCTOR PIXLEY KASEME (WEST) STREET – ALONG PIXLEY KASEME, RIGHT INTO MAHATMA GANDHI ROAD, RIGHT INTO ANTON LEMBEDE, STRAIGHT INTO KHUZIMPI SHEZI ROAD, RIGHT INTO RICK TURNER AVENUE, TURN RIGHT INTO PRINCESS ALICE AVENUE TO JUBILEE HALL BUS STOP, HOWARD CAMPUS.

RETURN FROM HOWARD CAMPUS JUBILEE HALL BUS STOP VIA PRINCESS ALICE AVENUE, LEFT INTO RICK TURNER, LEFT INTO UMBILO, RIGHT INTO BEREA INTO DOCTOR PIXLEY KASEME (WEST) STREET TO TERMINATE AT330 DOCTOR PIXLEY KASEME STREET.

ESCOMBE / BEREA; 34 UMBILO ROAD – FROM TERMINUS 34 UMBILO ROAD, LEFT INTO BEREA STREET, LEFT INTO BULWER ROAD, RIGHT INTO RICK TURNER TURN RIGHT INTO PRINCESS ALICE AVENUE TO JUBILEE HALL BUS STOP, HOWARD CAMPUS.

RETURN FROM HOWARD CAMPUS JUBILEE HALL BUS STOP VIA PRINCESS ALICE AVENUE, LEFT INTO RICK TURNER, LEFT INTO UMBILO, TO

RETURN FROM HOWARD CAMPUS JUBILEE HALL BUS STOP VIA PRINCESS ALICE AVENUE, LEFT INTO RICK TURNER, LEFT INTO UMBILO, TO TERMINATE AT34 UMBILO ROAD.

CAMDEN; CORNER OF HUNT AND CHE GUEVARA STREET, BUS STOP – ALONG CHE GUEVARA ROAD, RIGHT INTO MAGWAZA MPHALALA, RIGHT INTO RICK TURNER ROAD, RIGHT INTO PRINCESS ALICE AVENUE TO JUBILEE HALL BUS STOP, HOWARD CAMPUS.

RETURN FROM HOWARD CAMPUS JUBILEE HALL BUS STOP VIA PRINCESS ALICE AVENUE, LEFT INTO RICK TURNER, LEFT INTO UMBILO, LEFT INTO CHE GUEVARA STREET TO BUS STOP AT THE CORNER OF HUNT AND CHE GUEVARA STREET.

SEABOARD; 57 ANTON LEMBEDE STREET – ALONG ANTON LEMBEDE STREET, STRAIGHT INTO KHUZIMPI SHEZI ROAD, RIGHT INTO RICK TURNER AVENUE, TURN RIGHT INTO PRINCESS ALICE AVENUE LEFT INTO RICK TURNER, LEFT INTO UMBILO ROAD, RIGHT INTO BEREA ROAD, INTO WEST STREET RIGHT INTO MAHATMA GANDHI ROAD RIGHT TO57 ANTON LEMBEDE STREET.

SAN SABLE: 84 HOSPITAL ROAD — DOWN HOSPITAL ROAD, RIGHT INTO RIGHT INTO RICK TURNER AVENUE FOLD RIGHT INTO RESET, STRAIGHT INTO RICK TURNER AVENUE FOLD RIGHT INTO RICK TURNER STREET, STRAIGHT INTO RICK TURNER SHEZI ROAD, RIGHT INTO RICK TURNER, LEFT INTO ANTON LEMBEDE STREET, STRAIGHT INTO RICK TURNER AVENUE TO JUBILEE THAN RIGHT INTO RICK TURNER AVENUE TO JUBILEE THAN RIGHT INTO RICK TURNER AVENUE TO JUBILEE HALL BUS STOP HOWARD.

KHUZIMPI SHEZI ROAD, RIGHT INTO RICK TURNER AVENUE, TURN RIGHT INTO PRINCESS ALIĆE AVENUE TO JUBILEE HALL BUS STOP, HOWARD

RETURN FROM HOWARD CAMPUS JUBILEE HALL BUS STOP ALONG PRINCESS ALIVE AVENUE LEFT INTI RICK TURNER, LEFT INTO UMBILO, RIGHT

INTO BEREA ROAD INTO WEST STREET RIGHT INTO MAHATMA GANDHI LEFT TOXA HOSPITAL ROAD.

LANDMARK; 393 DOCTOR PIXLEY KASEME STREET – ALONG DOCTOR PIXLEY KASEME STREET, RIGHT INTO MAHATMA GANDHI STREET, INTO ANTON

LEMBEDE STREET, STRAIGHT INTO KHUZIMPI SHEZI ROAD, RIGHT INTO RICK TURNER AVENUE, TURN RIGHT INTO PRINCESS ALICE AVENUE TO JUBILEE HALL BUS STOP, HOWARD CAMPUS .
RETURN FROM HOWARD CAMPUS JUBILEE HALL BUS STOP ALONG PRINCESS ALICE AVENUE, LEFT INTO RICK TURNER, LEFT INTO UMBILO, RIGHT

INTO BEREA ROAD INTO DOCTOR PIXLEY KASEME STREET TO RESIDENCE AT393 DOCTOR PIXLEY KASEME STREET.
RESERVOIR HEIGHTS; BUS STOP AT MOUNT BATTEN DRIVE LAYBY OPPOSITE POLICE STATION AND WINCHESTER ROAD-DOWN MT. BATTEN DRIVE,
TURN RIGHT ON TO THE N2, LEFT ONTO THE N3, LEFT AT SHERWOOD OFF RAMP, FOLLOW KING CETSHWAYO HIGHWAY, TURN RIGHT INTO CATO MANOR GARDENS, LEFT INTO RICK TURNER ROAD, TURN RIGHT INTO PRINCESS ALICE AVENUE TO JUBILEE HALL BUS STOP, HOWARD. RETURN VIA SAME ROUTE.

ASPARAVICTORIA HEIGHTS; AT204 YUSUF DADOO STREET, BUS STOP- DOWN YUSUF DADOO STREET, TURN RIGHT INTO ANTON LEMBEDE, STRAIGHT INTO KHUZIMPI SHEZI ROAD, RIGHT INTO RICK TURNER AVENUE, TURN RIGHT INTO PRINCESS ALICE AVENUE TO JUBILEE HALL BUS STOP HOWARD CAMPUS.

RETURN FROM HOWARD CAMPUS JUBILEE BUS STOP ALONG PRINCESS ALICE AVENUE, LEFT INTO RICK TURNER, LEFT INTO UMBILO, RIGHT INTO BEREA ROAD LEFT INTO WARWICK AVENUE, RIGHT INTO ALICE STREET, RIGHT T0204 YUSUF DADOO STREET BUS STOP.
DISNEY HEIGHTS; 201 SPARKS ROAD – FROM SPARKS ROAD LEFT TO RANDLES ROAD, KEEP RIGHT AT WATERFALL ROAD, TURN LEFT INTO KING CETSHWAYO HIGHWAY, FOLLOW ROAD TO THE RIGHT, TURN LEFT AT RICK TURNER ROAD, TURN RIGHT INTO PRINCESS ALICE AVENUE TO JUBILEE HALL BUS STOP, HOWARD CAMPUS.

RETURN VIA SAME ROUTE.
ESSENWOOD: - 234 ESSENWOOD ROAD – ALONG ESSENWOOD ROAD, TURN LEFT INTO VAUSE ROAD, RIGHT INTO OVERPORT DRIVE, TURN RIGHT INTO PROBLEM MKHIZE BECOMES BULWER, TURN RIGHT INTO RICK TURNER ROAD, TURN RIGHT INTO PRINCESS ALICE AVENUE, TO JUBILEE HALL

BUS STOP, HOWARD CAMPUS. RETURN FROM HOWARD CAMPUS ALONG PRINCESS ALICE AVENUE, TURN LEFT INTO RICK TURNER, LEFT INTO UMBILO, LEFT INTO BEREA ROAD

REIDRI FROM HOWARD CAMPUS ALONG PRINCESS ALICE AVENUE, TORK LEFT INTO RICK TURNER, LEFT INTO UMBILO, LEFT INTO BEREA ROAD RIGHT TO 234 ESSENWOOD ROAD (RESIDENCE).

DERBY STREET: 13 DERBY STREET – LEFT INTO DR. YUSUF DADOO STREET INTO ANTON LEMBEDE STREET, STRAIGHT INTO KHUZIMPI SHEZI ROAD, RIGHT INTO RICK TURNER AVENUE, TURN RIGHT INTO PRINCESS ALICE AVENUE TO JUBILEE HALL BUS STOP, HOWARD CAMPUS.

RETURN FROM HOWARD CAMPUS ALONG PRINCESS ALICE AVENUE, TURN LEFT INTO RICK TURNER, LEFT INTO UMBILO ROAD, RIGHT INTO BEREA INTO WARWICK, TURN RIGHT INTO ALICE STREET, LEFT INTO ALBERT STREET, RIGHT T03 DERBY STREET.

NEW COMPLEX: 44 BOWEN AVENUE – FROM BUS STOP ON BOWAN AVENUE, TURN RIGHT INTO GROSVENOR ROAD, TURN RIGHT INTO RICK TURNER

ROAD, TURN LEFT INTO PRINCESS ALICE AVENUE TO JUBILEE HALL BUS STOP, HOWARD CAMPUS.
RETURN VIA SAME ROUTE.
WAKESLEIGH; 157 WAKESLEIGH ROAD – PICK-UP AT LAYBY NEXT TO THE RESIDENCE - ALONG WAKESLEIGH ROAD INTO VUSI MZIMELA ROAD, TURN

RIGHT INTO RICK TURNER, TAKE FOURTH LEFT INTO PRINCESS ALIVE AVENUE, TO JUBILEE HALL BUS STOP, HOWARD CAMPUS RETURN VIA SAME ROUTE.

INTERCAMPUS (WESTVILLE TO HOWARD) - FROM WESTVILLE CAMPUS FOLLOW UNIVERSITY ROAD, TURN RIGHT ONTO KING CETSHWAYO HIGHWAY, TURN RIGHT INTO VUSI MZIMELA ROAD, TURN LEFT INTO MARY THIPE STREET, TURN RIGHT INTO SPORT ROAD, TURN LEFT INTO DALE ROAD, TURN RIGHT INTO QUEEN ELIZABETH AVENUE, TURN RIGHT INTO GATE NO2 INTO HOWARD CAMPUS. RETURN VIA SAME ROUTE.

NB: FOOT NOTE TO ALL ROUTES SPECIFIED IN THIS ANNEXURE:

BETWEEN 18H00 AND 07H00 ALL ROUTES AS SPECIFIED IN THIS ANNEXURE, SHALL OPERATE ALONG THE PRESCRIBED ROUTES, TO AND FROM HOWARD COLLEGE ALONG RICK TURNER ROAD ONLY.

BETWEEN 07H00 AND 18H00 ALL RESIDENCE ROUTES AS SPECIFIED IN THIS ANNEXURE, SHALL TERMINATE AND DEPART FROM THE JUBILEE HALL

BUS STOP ONLY.
CHARTER SERVICE IN TERMS OF SECTION 1 (VI) OF ACT 22, OF 2000:
FROM PLACE OF BUSINESS AT 254 RICHMOND ROAD, MARIANHILL, PINETOWN FROM WHERE THE VEHICLE WILL BE DISPATCHED TO A PREARRANGED PICK-UP POINT WITHIN THE PROVINCE OF KWAZULU-NATAL AND FROM SUCH A POINT TO POINTS WITHIN THE REPUBLIC OF SOUTH
AFRICA AND RETURN TO THE PRE-ARRANGED PICK-UP POINTS.
RENDER A "CHARTER SERVICE" AS CONTEMPLATED BY CHAPTER 1 OF ACT NO. 5, OF 2009: NATIONAL LAND TRANSPORT ACT, 2009: MEANS A PUBLIC
TRANSPORT SERVICE OPERATED BY ROAD INVOLVING THE HIRE OF A VEHICLE AND A DRIVER FOR A JOURNEY AT A CHARGE ARRANGED
BEFOREHAND WITH THE OPERATOR, WHERE-



LGKZNG17-2019-JUL

REGION: ALL

4	`	Application Number: APP0113027
7)	Application Number: APPUT 3027

Applicant: MARINPINE TRANSPORT (PTY) LTD **ID NO.** 1970/014849/07 3) Association: NOT AVAILABLE

Existing Licence Holder: NOT APPLICABLE **ID NO.** NOT APPLICABLE 5)

Type of application: NEW OPERATING LICENCE 7)

Vehicle Type: BUS 9)

Region: DURBAN WEST 11)

Gazette Number: LGKZNG17-2019-JUL 2)

Applicant Address: PO BOX 386 PINETOWN 4) 3600

Existing Licence Holder Address: NOT APPLICABLE 6)

Operating Licence Number: NOTAVAILABLE 8)

1 X 65 (SEATED) + 8 (STANDING) 10)

LGKZNG17-2019-JUL

REGION: ALL

12.1 KZPRERC2782673 - VARIOUS BUS ROUTES - MARINPINE TRANSPORT - UNIVERSITY ROUTES

MARINPINE TRANSPORT (PTY) LTD TRADING AS OLYMPIC BUS LINES

ACUTT; 251 ANTON LEMBEDE STREET – (BUSES TO TERMINATE IN ANTON LEMBEDE ONLY) ALONG ANTON LEMBEDE INTO KHUZIMPI SHEZI ROAD (WILLIAMS ROAD) INTO SYDNEY ROAD, RIGHT INTO RICK TURNER AVENUE, TURN RIGHT INTO PRINCESS ALICE AVENUE TO JUBILEE HALL BUS STOP HOWARD CAMPUS

HOWARD CAMPUS.

RETURN FROM HOWARD CAMPUS JUBILEE HALL VIA PRINCESS ALICE AVENUE INTO RICK TURNER, LEFT INTO UMBILO ROAD, RIGHT INTO BEREA ROAD INTO WEST STREET RIGHT INTO MAHATMA GANDHI ROAD RIGHT INTO ANTON LEMBEDE TO TERMINATE A'251 ANTON LEMBEDE.

ANCHOR / PARKLEIGH; 82 DIAKONIA STREET – TURN ONTO JOSEPH MDULI STREET, LEFT INTO ANTON LEMBEDE, STRAIGHT INTO KHUZIMPI SHEZI ROAD (WILLIAMS ROAD)INTO SYDNEY ROAD, RIGHT INTO RICK TURNER AVENUE, TURN RIGHT INTO PRINCESS ALICE AVENUE TO JUBILEE HALL BUS STOP, HOWARD CAMPUS.

RETURN FROM HOWARD CAMPUS JUBILEE HALL BUS STOP VIA PRINCESS ALICE LEFT INTO RICK TURNER, LEFT INTO UMBILO, INTO BEREA ROAD INTO WARWICK AVENUE RIGHT INTO ALICE STREET RIGHT INTO YUSUF DADOO RIGHT INTO ANTON LEMBEDE INTO DIAKONA STREET TO TERMINATE AT 82 DIAKONA STREET

AT 82 DIAKONA STREET.

COLONIAL; 330 DOCTOR PIXLEY KASEME (WEST) STREET – ALONG PIXLEY KASEME, RIGHT INTO MAHATMA GANDHI ROAD, RIGHT INTO ANTON LEMBEDE, STRAIGHT INTO KHUZIMPI SHEZI ROAD, RIGHT INTO RICK TURNER AVENUE, TURN RIGHT INTO PRINCESS ALICE AVENUE TO JUBILEE HALL BUS STOP, HOWARD CAMPUS.

RETURN FROM HOWARD CAMPUS JUBILEE HALL BUS STOP VIA PRINCESS ALICE AVENUE, LEFT INTO RICK TURNER, LEFT INTO UMBILO, RIGHT INTO BEREA INTO DOCTOR PIXLEY KASEME (WEST) STREET TO TERMINATE AT330 DOCTOR PIXLEY KASEME STREET.

ESCOMBE / BEREA; 34 UMBILO ROAD – FROM TERMINUS 34 UMBILO ROAD, LEFT INTO BEREA STREET, LEFT INTO BULWER ROAD, RIGHT INTO RICK TURNER TURN RIGHT INTO PRINCESS ALICE AVENUE TO JUBILEE HALL BUS STOP, HOWARD CAMPUS.

RETURN FROM HOWARD CAMPUS JUBILEE HALL BUS STOP VIA PRINCESS ALICE AVENUE, LEFT INTO RICK TURNER, LEFT INTO UMBILO, TO

RETURN FROM HOWARD CAMPUS JUBILEE HALL BUS STOP VIA PRINCESS ALICE AVENUE, LEFT INTO RICK TURNER, LEFT INTO UMBILO, TO TERMINATE AT34 UMBILO ROAD.

CAMDEN; CORNER OF HUNT AND CHE GUEVARA STREET, BUS STOP – ALONG CHE GUEVARA ROAD, RIGHT INTO MAGWAZA MPHALALA, RIGHT INTO RICK TURNER ROAD, RIGHT INTO PRINCESS ALICE AVENUE TO JUBILEE HALL BUS STOP, HOWARD CAMPUS.

RETURN FROM HOWARD CAMPUS JUBILEE HALL BUS STOP VIA PRINCESS ALICE AVENUE, LEFT INTO RICK TURNER, LEFT INTO UMBILO, LEFT INTO CHE GUEVARA STREET TO BUS STOP AT THE CORNER OF HUNT AND CHE GUEVARA STREET.

SEABOARD; 57 ANTON LEMBEDE STREET – ALONG ANTON LEMBEDE STREET, STRAIGHT INTO KHUZIMPI SHEZI ROAD, RIGHT INTO RICK TURNER AVENUE, TURN RIGHT INTO PRINCESS ALICE AVENUE LEFT INTO RICK TURNER, LEFT INTO UMBILO ROAD, RIGHT INTO BEREA ROAD, INTO WEST STREET RIGHT INTO MAHATMA GANDHI ROAD RIGHT TO57 ANTON LEMBEDE STREET.

SAN SABLE: 84 HOSPITAL ROAD — DOWN HOSPITAL ROAD, RIGHT INTO RIGHT INTO RICK TURNER AVENUE FOLD RIGHT INTO RESET, STRAIGHT INTO RICK TURNER AVENUE FOLD RIGHT INTO RICK TURNER STREET, STRAIGHT INTO RICK TURNER SHEZI ROAD, RIGHT INTO RICK TURNER, LEFT INTO ANTON LEMBEDE STREET, STRAIGHT INTO RICK TURNER AVENUE TO JUBILEE THAN RIGHT INTO RICK TURNER AVENUE TO JUBILEE THAN RIGHT INTO RICK TURNER AVENUE TO JUBILEE HALL BUS STOP HOWARD. KHUZIMPI SHEZI ROAD, RIGHT INTO RICK TURNER AVENUE, TURN RIGHT INTO PRINCESS ALIĆE AVENUE TO JUBILEE HALL BUS STOP, HOWARD

RETURN FROM HOWARD CAMPUS JUBILEE HALL BUS STOP ALONG PRINCESS ALIVE AVENUE LEFT INTI RICK TURNER, LEFT INTO UMBILO, RIGHT

INTO BEREA ROAD INTO WEST STREET RIGHT INTO MAHATMA GANDHI LEFT TOXA HOSPITAL ROAD.

LANDMARK; 393 DOCTOR PIXLEY KASEME STREET – ALONG DOCTOR PIXLEY KASEME STREET, RIGHT INTO MAHATMA GANDHI STREET, INTO ANTON

LEMBEDE STREET, STRAIGHT INTO KHUZIMPI SHEZI ROAD, RIGHT INTO RICK TURNER AVENUE, TURN RIGHT INTO PRINCESS ALICE AVENUE TO

JUBILEE HALL BUS STOP, HOWARD CAMPUS .
RETURN FROM HOWARD CAMPUS JUBILEE HALL BUS STOP ALONG PRINCESS ALICE AVENUE, LEFT INTO RICK TURNER, LEFT INTO UMBILO, RIGHT

INTO BEREA ROAD INTO DOCTOR PIXLEY KASEME STREET TO RESIDENCE AT393 DOCTOR PIXLEY KASEME STREET.
RESERVOIR HEIGHTS; BUS STOP AT MOUNT BATTEN DRIVE LAYBY OPPOSITE POLICE STATION AND WINCHESTER ROAD-DOWN MT. BATTEN DRIVE,
TURN RIGHT ON TO THE N2, LEFT ONTO THE N3, LEFT AT SHERWOOD OFF RAMP, FOLLOW KING CETSHWAYO HIGHWAY, TURN RIGHT INTO CATO MANOR GARDENS, LEFT INTO RICK TURNER ROAD, TURN RIGHT INTO PRINCESS ALICE AVENUE TO JUBILEE HALL BUS STOP, HOWARD. RETURN VIA SAME ROUTE.

ASPARAVICTORIA HEIGHTS; AT204 YUSUF DADOO STREET, BUS STOP- DOWN YUSUF DADOO STREET, TURN RIGHT INTO ANTON LEMBEDE, STRAIGHT INTO KHUZIMPI SHEZI ROAD, RIGHT INTO RICK TURNER AVENUE, TURN RIGHT INTO PRINCESS ALICE AVENUE TO JUBILEE HALL BUS STOP HOWARD CAMPUS.

RETURN FROM HOWARD CAMPUS JUBILEE BUS STOP ALONG PRINCESS ALICE AVENUE, LEFT INTO RICK TURNER, LEFT INTO UMBILO, RIGHT INTO BEREA ROAD LEFT INTO WARWICK AVENUE, RIGHT INTO ALICE STREET, RIGHT T0204 YUSUF DADOO STREET BUS STOP.
DISNEY HEIGHTS; 201 SPARKS ROAD – FROM SPARKS ROAD LEFT TO RANDLES ROAD, KEEP RIGHT AT WATERFALL ROAD, TURN LEFT INTO KING CETSHWAYO HIGHWAY, FOLLOW ROAD TO THE RIGHT, TURN LEFT AT RICK TURNER ROAD, TURN RIGHT INTO PRINCESS ALICE AVENUE TO JUBILEE HALL BUS STOP, HOWARD CAMPUS.

RETURN VIA SAME ROUTE.
ESSENWOOD: - 234 ESSENWOOD ROAD – ALONG ESSENWOOD ROAD, TURN LEFT INTO VAUSE ROAD, RIGHT INTO OVERPORT DRIVE, TURN RIGHT INTO PROBLEM MKHIZE BECOMES BULWER, TURN RIGHT INTO RICK TURNER ROAD, TURN RIGHT INTO PRINCESS ALICE AVENUE, TO JUBILEE HALL BUS STOP, HOWARD CAMPUS. RETURN FROM HOWARD CAMPUS ALONG PRINCESS ALICE AVENUE, TURN LEFT INTO RICK TURNER, LEFT INTO UMBILO, LEFT INTO BEREA ROAD

REIDRI FROM HOWARD CAMPUS ALONG PRINCESS ALICE AVENUE, TORK LEFT INTO RICK TURNER, LEFT INTO UMBILO, LEFT INTO BEREA ROAD RIGHT TO 234 ESSENWOOD ROAD (RESIDENCE).

DERBY STREET: 13 DERBY STREET – LEFT INTO DR. YUSUF DADOO STREET INTO ANTON LEMBEDE STREET, STRAIGHT INTO KHUZIMPI SHEZI ROAD, RIGHT INTO RICK TURNER AVENUE, TURN RIGHT INTO PRINCESS ALICE AVENUE TO JUBILEE HALL BUS STOP, HOWARD CAMPUS.

RETURN FROM HOWARD CAMPUS ALONG PRINCESS ALICE AVENUE, TURN LEFT INTO RICK TURNER, LEFT INTO UMBILO ROAD, RIGHT INTO BEREA INTO WARWICK, TURN RIGHT INTO ALICE STREET, LEFT INTO ALBERT STREET, RIGHT T03 DERBY STREET.

NEW COMPLEX: 44 BOWEN AVENUE – FROM BUS STOP ON BOWAN AVENUE, TURN RIGHT INTO GROSVENOR ROAD, TURN RIGHT INTO RICK TURNER

ROAD, TURN LEFT INTO PRINCESS ALICE AVENUE TO JUBILEE HALL BUS STOP, HOWARD CAMPUS.
RETURN VIA SAME ROUTE.
WAKESLEIGH; 157 WAKESLEIGH ROAD – PICK-UP AT LAYBY NEXT TO THE RESIDENCE - ALONG WAKESLEIGH ROAD INTO VUSI MZIMELA ROAD, TURN

RIGHT INTO RICK TURNER, TAKE FOURTH LEFT INTO PRINCESS ALIVE AVENUE, TO JUBILEE HALL BUS STOP, HOWARD CAMPUS RETURN VIA SAME ROUTE.

INTERCAMPUS (WESTVILLE TO HOWARD) - FROM WESTVILLE CAMPUS FOLLOW UNIVERSITY ROAD, TURN RIGHT ONTO KING CETSHWAYO HIGHWAY, TURN RIGHT INTO VUSI MZIMELA ROAD, TURN LEFT INTO MARY THIPE STREET, TURN RIGHT INTO SPORT ROAD, TURN LEFT INTO DALE ROAD, TURN RIGHT INTO QUEEN ELIZABETH AVENUE, TURN RIGHT INTO GATE NO2 INTO HOWARD CAMPUS. RETURN VIA SAME ROUTE.

NB: FOOT NOTE TO ALL ROUTES SPECIFIED IN THIS ANNEXURE:

BETWEEN 18H00 AND 07H00 ALL ROUTES AS SPECIFIED IN THIS ANNEXURE, SHALL OPERATE ALONG THE PRESCRIBED ROUTES, TO AND FROM HOWARD COLLEGE ALONG RICK TURNER ROAD ONLY.

BETWEEN 07H00 AND 18H00 ALL RESIDENCE ROUTES AS SPECIFIED IN THIS ANNEXURE, SHALL TERMINATE AND DEPART FROM THE JUBILEE HALL

BUS STOP ONLY.
CHARTER SERVICE IN TERMS OF SECTION 1 (VI) OF ACT 22, OF 2000:
FROM PLACE OF BUSINESS AT 254 RICHMOND ROAD, MARIANHILL, PINETOWN FROM WHERE THE VEHICLE WILL BE DISPATCHED TO A PREARRANGED PICK-UP POINT WITHIN THE PROVINCE OF KWAZULU-NATAL AND FROM SUCH A POINT TO POINTS WITHIN THE REPUBLIC OF SOUTH
AFRICA AND RETURN TO THE PRE-ARRANGED PICK-UP POINTS.
RENDER A "CHARTER SERVICE" AS CONTEMPLATED BY CHAPTER 1 OF ACT NO. 5, OF 2009: NATIONAL LAND TRANSPORT ACT, 2009: MEANS A PUBLIC
TRANSPORT SERVICE OPERATED BY ROAD INVOLVING THE HIRE OF A VEHICLE AND A DRIVER FOR A JOURNEY AT A CHARGE ARRANGED
BEFOREHAND WITH THE OPERATOR, WHERE-



LGKZNG17-2019-JUL

REGION: ALL

3) Applicant: MARINPINE TRANSPORT (PTY) LTD ID NO. 1970/014849/07
Association: NOT AVAILABLE

5) Existing Licence Holder: NOT APPLICABLE ID NO. NOT APPLICABLE

7) Type of application: NEW OPERATING LICENCE

9) Vehicle Type: BUS

11) Region: DURBAN WEST

2) Gazette Number: LGKZNG17-2019-JUL

4) Applicant Address: PO BOX 386 PINETOWN 3600

6) Existing Licence Holder Address: NOT APPLICABLE

8) Operating Licence Number: NOTAVAILABLE

10) 1 X 64 (SEATED) + 8 (STANDING)

LGKZNG17-2019-JUL

REGION: ALL

12.1 KZPRERC2782673 - VARIOUS BUS ROUTES - MARINPINE TRANSPORT - UNIVERSITY ROUTES

MARINPINE TRANSPORT (PTY) LTD TRADING AS OLYMPIC BUS LINES

ACUTT; 251 ANTON LEMBEDE STREET – (BUSES TO TERMINATE IN ANTON LEMBEDE ONLY) ALONG ANTON LEMBEDE INTO KHUZIMPI SHEZI ROAD (WILLIAMS ROAD) INTO SYDNEY ROAD, RIGHT INTO RICK TURNER AVENUE, TURN RIGHT INTO PRINCESS ALICE AVENUE TO JUBILEE HALL BUS STOP HOWARD CAMPUS

HOWARD CAMPUS.

RETURN FROM HOWARD CAMPUS JUBILEE HALL VIA PRINCESS ALICE AVENUE INTO RICK TURNER, LEFT INTO UMBILO ROAD, RIGHT INTO BEREA ROAD INTO WEST STREET RIGHT INTO MAHATMA GANDHI ROAD RIGHT INTO ANTON LEMBEDE TO TERMINATE A'251 ANTON LEMBEDE.

ANCHOR / PARKLEIGH; 82 DIAKONIA STREET – TURN ONTO JOSEPH MDULI STREET, LEFT INTO ANTON LEMBEDE, STRAIGHT INTO KHUZIMPI SHEZI ROAD (WILLIAMS ROAD)INTO SYDNEY ROAD, RIGHT INTO RICK TURNER AVENUE, TURN RIGHT INTO PRINCESS ALICE AVENUE TO JUBILEE HALL BUS STOP, HOWARD CAMPUS.

RETURN FROM HOWARD CAMPUS JUBILEE HALL BUS STOP VIA PRINCESS ALICE LEFT INTO RICK TURNER, LEFT INTO UMBILO, INTO BEREA ROAD INTO WARWICK AVENUE RIGHT INTO ALICE STREET RIGHT INTO YUSUF DADOO RIGHT INTO ANTON LEMBEDE INTO DIAKONA STREET TO TERMINATE AT 82 DIAKONA STREET

AT 82 DIAKONA STREET.

COLONIAL; 330 DOCTOR PIXLEY KASEME (WEST) STREET – ALONG PIXLEY KASEME, RIGHT INTO MAHATMA GANDHI ROAD, RIGHT INTO ANTON LEMBEDE, STRAIGHT INTO KHUZIMPI SHEZI ROAD, RIGHT INTO RICK TURNER AVENUE, TURN RIGHT INTO PRINCESS ALICE AVENUE TO JUBILEE HALL BUS STOP, HOWARD CAMPUS.

RETURN FROM HOWARD CAMPUS JUBILEE HALL BUS STOP VIA PRINCESS ALICE AVENUE, LEFT INTO RICK TURNER, LEFT INTO UMBILO, RIGHT INTO BEREA INTO DOCTOR PIXLEY KASEME (WEST) STREET TO TERMINATE AT330 DOCTOR PIXLEY KASEME STREET.

ESCOMBE / BEREA; 34 UMBILO ROAD – FROM TERMINUS 34 UMBILO ROAD, LEFT INTO BEREA STREET, LEFT INTO BULWER ROAD, RIGHT INTO RICK TURNER TURN RIGHT INTO PRINCESS ALICE AVENUE TO JUBILEE HALL BUS STOP, HOWARD CAMPUS.

RETURN FROM HOWARD CAMPUS JUBILEE HALL BUS STOP VIA PRINCESS ALICE AVENUE, LEFT INTO RICK TURNER, LEFT INTO UMBILO, TO

RETURN FROM HOWARD CAMPUS JUBILEE HALL BUS STOP VIA PRINCESS ALICE AVENUE, LEFT INTO RICK TURNER, LEFT INTO UMBILO, TO TERMINATE AT34 UMBILO ROAD.

CAMDEN; CORNER OF HUNT AND CHE GUEVARA STREET, BUS STOP – ALONG CHE GUEVARA ROAD, RIGHT INTO MAGWAZA MPHALALA, RIGHT INTO RICK TURNER ROAD, RIGHT INTO PRINCESS ALICE AVENUE TO JUBILEE HALL BUS STOP, HOWARD CAMPUS.

RETURN FROM HOWARD CAMPUS JUBILEE HALL BUS STOP VIA PRINCESS ALICE AVENUE, LEFT INTO RICK TURNER, LEFT INTO UMBILO, LEFT INTO CHE GUEVARA STREET TO BUS STOP AT THE CORNER OF HUNT AND CHE GUEVARA STREET.

SEABOARD; 57 ANTON LEMBEDE STREET – ALONG ANTON LEMBEDE STREET, STRAIGHT INTO KHUZIMPI SHEZI ROAD, RIGHT INTO RICK TURNER AVENUE, TURN RIGHT INTO PRINCESS ALICE AVENUE LEFT INTO RICK TURNER, LEFT INTO UMBILO ROAD, RIGHT INTO BEREA ROAD, INTO WEST STREET RIGHT INTO MAHATMA GANDHI ROAD RIGHT TO57 ANTON LEMBEDE STREET.

SAN SABLE: 84 HOSPITAL ROAD — DOWN HOSPITAL ROAD, RIGHT INTO RIGHT INTO RICK TURNER AVENUE FOLD RIGHT INTO RESET, STRAIGHT INTO RICK TURNER AVENUE FOLD RIGHT INTO RICK TURNER STREET, STRAIGHT INTO RICK TURNER SHEZI ROAD, RIGHT INTO RICK TURNER, LEFT INTO ANTON LEMBEDE STREET, STRAIGHT INTO RICK TURNER AVENUE TO JUBILEE THAN RIGHT INTO RICK TURNER AVENUE TO JUBILEE THAN RIGHT INTO RICK TURNER AVENUE TO JUBILEE HALL BUS STOP HOWARD.

KHUZIMPI SHEZI ROAD, RIGHT INTO RICK TURNER AVENUE, TURN RIGHT INTO PRINCESS ALIĆE AVENUE TO JUBILEE HALL BUS STOP, HOWARD

RETURN FROM HOWARD CAMPUS JUBILEE HALL BUS STOP ALONG PRINCESS ALIVE AVENUE LEFT INTI RICK TURNER, LEFT INTO UMBILO, RIGHT

INTO BEREA ROAD INTO WEST STREET RIGHT INTO MAHATMA GANDHI LEFT TOXA HOSPITAL ROAD.

LANDMARK; 393 DOCTOR PIXLEY KASEME STREET – ALONG DOCTOR PIXLEY KASEME STREET, RIGHT INTO MAHATMA GANDHI STREET, INTO ANTON

LEMBEDE STREET, STRAIGHT INTO KHUZIMPI SHEZI ROAD, RIGHT INTO RICK TURNER AVENUE, TURN RIGHT INTO PRINCESS ALICE AVENUE TO

JUBILEE HALL BUS STOP, HOWARD CAMPUS .
RETURN FROM HOWARD CAMPUS JUBILEE HALL BUS STOP ALONG PRINCESS ALICE AVENUE, LEFT INTO RICK TURNER, LEFT INTO UMBILO, RIGHT

INTO BEREA ROAD INTO DOCTOR PIXLEY KASEME STREET TO RESIDENCE AT393 DOCTOR PIXLEY KASEME STREET.
RESERVOIR HEIGHTS; BUS STOP AT MOUNT BATTEN DRIVE LAYBY OPPOSITE POLICE STATION AND WINCHESTER ROAD-DOWN MT. BATTEN DRIVE,
TURN RIGHT ON TO THE N2, LEFT ONTO THE N3, LEFT AT SHERWOOD OFF RAMP, FOLLOW KING CETSHWAYO HIGHWAY, TURN RIGHT INTO CATO MANOR GARDENS, LEFT INTO RICK TURNER ROAD, TURN RIGHT INTO PRINCESS ALICE AVENUE TO JUBILEE HALL BUS STOP, HOWARD. RETURN VIA SAME ROUTE.

ASPARAVICTORIA HEIGHTS; AT204 YUSUF DADOO STREET, BUS STOP- DOWN YUSUF DADOO STREET, TURN RIGHT INTO ANTON LEMBEDE, STRAIGHT INTO KHUZIMPI SHEZI ROAD, RIGHT INTO RICK TURNER AVENUE, TURN RIGHT INTO PRINCESS ALICE AVENUE TO JUBILEE HALL BUS STOP HOWARD CAMPUS.

RETURN FROM HOWARD CAMPUS JUBILEE BUS STOP ALONG PRINCESS ALICE AVENUE, LEFT INTO RICK TURNER, LEFT INTO UMBILO, RIGHT INTO BEREA ROAD LEFT INTO WARWICK AVENUE, RIGHT INTO ALICE STREET, RIGHT T0204 YUSUF DADOO STREET BUS STOP.
DISNEY HEIGHTS; 201 SPARKS ROAD – FROM SPARKS ROAD LEFT TO RANDLES ROAD, KEEP RIGHT AT WATERFALL ROAD, TURN LEFT INTO KING CETSHWAYO HIGHWAY, FOLLOW ROAD TO THE RIGHT, TURN LEFT AT RICK TURNER ROAD, TURN RIGHT INTO PRINCESS ALICE AVENUE TO JUBILEE HALL BUS STOP, HOWARD CAMPUS.

RETURN VIA SAME ROUTE.
ESSENWOOD: - 234 ESSENWOOD ROAD – ALONG ESSENWOOD ROAD, TURN LEFT INTO VAUSE ROAD, RIGHT INTO OVERPORT DRIVE, TURN RIGHT INTO PROBLEM MKHIZE BECOMES BULWER, TURN RIGHT INTO RICK TURNER ROAD, TURN RIGHT INTO PRINCESS ALICE AVENUE, TO JUBILEE HALL BUS STOP, HOWARD CAMPUS. RETURN FROM HOWARD CAMPUS ALONG PRINCESS ALICE AVENUE, TURN LEFT INTO RICK TURNER, LEFT INTO UMBILO, LEFT INTO BEREA ROAD

REIDRI FROM HOWARD CAMPUS ALONG PRINCESS ALICE AVENUE, TORK LEFT INTO RICK TURNER, LEFT INTO UMBILO, LEFT INTO BEREA ROAD RIGHT TO 234 ESSENWOOD ROAD (RESIDENCE).

DERBY STREET: 13 DERBY STREET – LEFT INTO DR. YUSUF DADOO STREET INTO ANTON LEMBEDE STREET, STRAIGHT INTO KHUZIMPI SHEZI ROAD, RIGHT INTO RICK TURNER AVENUE, TURN RIGHT INTO PRINCESS ALICE AVENUE TO JUBILEE HALL BUS STOP, HOWARD CAMPUS.

RETURN FROM HOWARD CAMPUS ALONG PRINCESS ALICE AVENUE, TURN LEFT INTO RICK TURNER, LEFT INTO UMBILO ROAD, RIGHT INTO BEREA INTO WARWICK, TURN RIGHT INTO ALICE STREET, LEFT INTO ALBERT STREET, RIGHT T03 DERBY STREET.

NEW COMPLEX: 44 BOWEN AVENUE – FROM BUS STOP ON BOWAN AVENUE, TURN RIGHT INTO GROSVENOR ROAD, TURN RIGHT INTO RICK TURNER

ROAD, TURN LEFT INTO PRINCESS ALICE AVENUE TO JUBILEE HALL BUS STOP, HOWARD CAMPUS.
RETURN VIA SAME ROUTE.
WAKESLEIGH; 157 WAKESLEIGH ROAD – PICK-UP AT LAYBY NEXT TO THE RESIDENCE - ALONG WAKESLEIGH ROAD INTO VUSI MZIMELA ROAD, TURN

RIGHT INTO RICK TURNER, TAKE FOURTH LEFT INTO PRINCESS ALIVE AVENUE, TO JUBILEE HALL BUS STOP, HOWARD CAMPUS RETURN VIA SAME ROUTE.

INTERCAMPUS (WESTVILLE TO HOWARD) - FROM WESTVILLE CAMPUS FOLLOW UNIVERSITY ROAD, TURN RIGHT ONTO KING CETSHWAYO HIGHWAY, TURN RIGHT INTO VUSI MZIMELA ROAD, TURN LEFT INTO MARY THIPE STREET, TURN RIGHT INTO SPORT ROAD, TURN LEFT INTO DALE ROAD, TURN RIGHT INTO QUEEN ELIZABETH AVENUE, TURN RIGHT INTO GATE NO2 INTO HOWARD CAMPUS. RETURN VIA SAME ROUTE.

NB: FOOT NOTE TO ALL ROUTES SPECIFIED IN THIS ANNEXURE:

BETWEEN 18H00 AND 07H00 ALL ROUTES AS SPECIFIED IN THIS ANNEXURE, SHALL OPERATE ALONG THE PRESCRIBED ROUTES, TO AND FROM HOWARD COLLEGE ALONG RICK TURNER ROAD ONLY.

BETWEEN 07H00 AND 18H00 ALL RESIDENCE ROUTES AS SPECIFIED IN THIS ANNEXURE, SHALL TERMINATE AND DEPART FROM THE JUBILEE HALL

BUS STOP ONLY.
CHARTER SERVICE IN TERMS OF SECTION 1 (VI) OF ACT 22, OF 2000:
FROM PLACE OF BUSINESS AT 254 RICHMOND ROAD, MARIANHILL, PINETOWN FROM WHERE THE VEHICLE WILL BE DISPATCHED TO A PREARRANGED PICK-UP POINT WITHIN THE PROVINCE OF KWAZULU-NATAL AND FROM SUCH A POINT TO POINTS WITHIN THE REPUBLIC OF SOUTH
AFRICA AND RETURN TO THE PRE-ARRANGED PICK-UP POINTS.
RENDER A "CHARTER SERVICE" AS CONTEMPLATED BY CHAPTER 1 OF ACT NO. 5, OF 2009: NATIONAL LAND TRANSPORT ACT, 2009: MEANS A PUBLIC
TRANSPORT SERVICE OPERATED BY ROAD INVOLVING THE HIRE OF A VEHICLE AND A DRIVER FOR A JOURNEY AT A CHARGE ARRANGED
BEFOREHAND WITH THE OPERATOR, WHERE-



LGKZNG17-2019-JUL

REGION: ALL

- 3) Applicant: MARINPINE TRANSPORT (PTY) LTD ID NO. 1970/014849/07
 Association: NOT AVAILABLE
- 5) Existing Licence Holder: NOT APPLICABLE ID NO. NOT APPLICABLE
- 7) Type of application: NEW OPERATING LICENCE
- 9) Vehicle Type: BUS
- 11) Region: DURBAN WEST

- 2) Gazette Number: LGKZNG17-2019-JUL
- 4) Applicant Address: PO BOX 386 PINETOWN 3600
- 6) Existing Licence Holder Address: NOT APPLICABLE
- 8) Operating Licence Number: NOTAVAILABLE
- **10)** 1 X 61 (SEATED) + 8 (STANDING)

LGKZNG17-2019-JUL

REGION: ALL

12.1 KZPRERC2782673 - VARIOUS BUS ROUTES - MARINPINE TRANSPORT - UNIVERSITY ROUTES

MARINPINE TRANSPORT (PTY) LTD TRADING AS OLYMPIC BUS LINES

ACUTT; 251 ANTON LEMBEDE STREET – (BUSES TO TERMINATE IN ANTON LEMBEDE ONLY) ALONG ANTON LEMBEDE INTO KHUZIMPI SHEZI ROAD (WILLIAMS ROAD) INTO SYDNEY ROAD, RIGHT INTO RICK TURNER AVENUE, TURN RIGHT INTO PRINCESS ALICE AVENUE TO JUBILEE HALL BUS STOP HOWARD CAMPUS

HOWARD CAMPUS.

RETURN FROM HOWARD CAMPUS JUBILEE HALL VIA PRINCESS ALICE AVENUE INTO RICK TURNER, LEFT INTO UMBILO ROAD, RIGHT INTO BEREA ROAD INTO WEST STREET RIGHT INTO MAHATMA GANDHI ROAD RIGHT INTO ANTON LEMBEDE TO TERMINATE A'251 ANTON LEMBEDE.

ANCHOR / PARKLEIGH; 82 DIAKONIA STREET – TURN ONTO JOSEPH MDULI STREET, LEFT INTO ANTON LEMBEDE, STRAIGHT INTO KHUZIMPI SHEZI ROAD (WILLIAMS ROAD)INTO SYDNEY ROAD, RIGHT INTO RICK TURNER AVENUE, TURN RIGHT INTO PRINCESS ALICE AVENUE TO JUBILEE HALL BUS STOP, HOWARD CAMPUS.

RETURN FROM HOWARD CAMPUS JUBILEE HALL BUS STOP VIA PRINCESS ALICE LEFT INTO RICK TURNER, LEFT INTO UMBILO, INTO BEREA ROAD INTO WARWICK AVENUE RIGHT INTO ALICE STREET RIGHT INTO YUSUF DADOO RIGHT INTO ANTON LEMBEDE INTO DIAKONA STREET TO TERMINATE AT 82 DIAKONA STREET

AT 82 DIAKONA STREET.

COLONIAL; 330 DOCTOR PIXLEY KASEME (WEST) STREET – ALONG PIXLEY KASEME, RIGHT INTO MAHATMA GANDHI ROAD, RIGHT INTO ANTON LEMBEDE, STRAIGHT INTO KHUZIMPI SHEZI ROAD, RIGHT INTO RICK TURNER AVENUE, TURN RIGHT INTO PRINCESS ALICE AVENUE TO JUBILEE HALL BUS STOP, HOWARD CAMPUS.

RETURN FROM HOWARD CAMPUS JUBILEE HALL BUS STOP VIA PRINCESS ALICE AVENUE, LEFT INTO RICK TURNER, LEFT INTO UMBILO, RIGHT INTO BEREA INTO DOCTOR PIXLEY KASEME (WEST) STREET TO TERMINATE AT330 DOCTOR PIXLEY KASEME STREET.

ESCOMBE / BEREA; 34 UMBILO ROAD – FROM TERMINUS 34 UMBILO ROAD, LEFT INTO BEREA STREET, LEFT INTO BULWER ROAD, RIGHT INTO RICK TURNER TURN RIGHT INTO PRINCESS ALICE AVENUE TO JUBILEE HALL BUS STOP, HOWARD CAMPUS.

RETURN FROM HOWARD CAMPUS JUBILEE HALL BUS STOP VIA PRINCESS ALICE AVENUE, LEFT INTO RICK TURNER, LEFT INTO UMBILO, TO

RETURN FROM HOWARD CAMPUS JUBILEE HALL BUS STOP VIA PRINCESS ALICE AVENUE, LEFT INTO RICK TURNER, LEFT INTO UMBILO, TO TERMINATE AT34 UMBILO ROAD.

CAMDEN; CORNER OF HUNT AND CHE GUEVARA STREET, BUS STOP – ALONG CHE GUEVARA ROAD, RIGHT INTO MAGWAZA MPHALALA, RIGHT INTO RICK TURNER ROAD, RIGHT INTO PRINCESS ALICE AVENUE TO JUBILEE HALL BUS STOP, HOWARD CAMPUS.

RETURN FROM HOWARD CAMPUS JUBILEE HALL BUS STOP VIA PRINCESS ALICE AVENUE, LEFT INTO RICK TURNER, LEFT INTO UMBILO, LEFT INTO CHE GUEVARA STREET TO BUS STOP AT THE CORNER OF HUNT AND CHE GUEVARA STREET.

SEABOARD; 57 ANTON LEMBEDE STREET – ALONG ANTON LEMBEDE STREET, STRAIGHT INTO KHUZIMPI SHEZI ROAD, RIGHT INTO RICK TURNER AVENUE, TURN RIGHT INTO PRINCESS ALICE AVENUE LEFT INTO RICK TURNER, LEFT INTO UMBILO ROAD, RIGHT INTO BEREA ROAD, INTO WEST STREET RIGHT INTO MAHATMA GANDHI ROAD RIGHT TO57 ANTON LEMBEDE STREET.

SAN SABLE: 84 HOSPITAL ROAD — DOWN HOSPITAL ROAD, RIGHT INTO RIGHT INTO RICK TURNER AVENUE FOLD RIGHT INTO RESET, STRAIGHT INTO RICK TURNER AVENUE FOLD RIGHT INTO RICK TURNER STREET, STRAIGHT INTO RICK TURNER SHEZI ROAD, RIGHT INTO RICK TURNER, LEFT INTO ANTON LEMBEDE STREET, STRAIGHT INTO RICK TURNER AVENUE TO JUBILEE THAN RIGHT INTO RICK TURNER AVENUE TO JUBILEE THAN RIGHT INTO RICK TURNER AVENUE TO JUBILEE HALL BUS STOP HOWARD.

KHUZIMPI SHEZI ROAD, RIGHT INTO RICK TURNER AVENUE, TURN RIGHT INTO PRINCESS ALIĆE AVENUE TO JUBILEE HALL BUS STOP, HOWARD

RETURN FROM HOWARD CAMPUS JUBILEE HALL BUS STOP ALONG PRINCESS ALIVE AVENUE LEFT INTI RICK TURNER, LEFT INTO UMBILO, RIGHT

INTO BEREA ROAD INTO WEST STREET RIGHT INTO MAHATMA GANDHI LEFT TOXA HOSPITAL ROAD.

LANDMARK; 393 DOCTOR PIXLEY KASEME STREET – ALONG DOCTOR PIXLEY KASEME STREET, RIGHT INTO MAHATMA GANDHI STREET, INTO ANTON

LEMBEDE STREET, STRAIGHT INTO KHUZIMPI SHEZI ROAD, RIGHT INTO RICK TURNER AVENUE, TURN RIGHT INTO PRINCESS ALICE AVENUE TO JUBILEE HALL BUS STOP, HOWARD CAMPUS .
RETURN FROM HOWARD CAMPUS JUBILEE HALL BUS STOP ALONG PRINCESS ALICE AVENUE, LEFT INTO RICK TURNER, LEFT INTO UMBILO, RIGHT

INTO BEREA ROAD INTO DOCTOR PIXLEY KASEME STREET TO RESIDENCE AT393 DOCTOR PIXLEY KASEME STREET.
RESERVOIR HEIGHTS; BUS STOP AT MOUNT BATTEN DRIVE LAYBY OPPOSITE POLICE STATION AND WINCHESTER ROAD-DOWN MT. BATTEN DRIVE,
TURN RIGHT ON TO THE N2, LEFT ONTO THE N3, LEFT AT SHERWOOD OFF RAMP, FOLLOW KING CETSHWAYO HIGHWAY, TURN RIGHT INTO CATO MANOR GARDENS, LEFT INTO RICK TURNER ROAD, TURN RIGHT INTO PRINCESS ALICE AVENUE TO JUBILEE HALL BUS STOP, HOWARD. RETURN VIA SAME ROUTE.

ASPARAVICTORIA HEIGHTS; AT204 YUSUF DADOO STREET, BUS STOP- DOWN YUSUF DADOO STREET, TURN RIGHT INTO ANTON LEMBEDE, STRAIGHT INTO KHUZIMPI SHEZI ROAD, RIGHT INTO RICK TURNER AVENUE, TURN RIGHT INTO PRINCESS ALICE AVENUE TO JUBILEE HALL BUS STOP HOWARD CAMPUS.

RETURN FROM HOWARD CAMPUS JUBILEE BUS STOP ALONG PRINCESS ALICE AVENUE, LEFT INTO RICK TURNER, LEFT INTO UMBILO, RIGHT INTO BEREA ROAD LEFT INTO WARWICK AVENUE, RIGHT INTO ALICE STREET, RIGHT T0204 YUSUF DADOO STREET BUS STOP.
DISNEY HEIGHTS; 201 SPARKS ROAD – FROM SPARKS ROAD LEFT TO RANDLES ROAD, KEEP RIGHT AT WATERFALL ROAD, TURN LEFT INTO KING CETSHWAYO HIGHWAY, FOLLOW ROAD TO THE RIGHT, TURN LEFT AT RICK TURNER ROAD, TURN RIGHT INTO PRINCESS ALICE AVENUE TO JUBILEE HALL BUS STOP, HOWARD CAMPUS.

RETURN VIA SAME ROUTE.
ESSENWOOD: - 234 ESSENWOOD ROAD – ALONG ESSENWOOD ROAD, TURN LEFT INTO VAUSE ROAD, RIGHT INTO OVERPORT DRIVE, TURN RIGHT INTO PROBLEM MKHIZE BECOMES BULWER, TURN RIGHT INTO RICK TURNER ROAD, TURN RIGHT INTO PRINCESS ALICE AVENUE, TO JUBILEE HALL BUS STOP, HOWARD CAMPUS. RETURN FROM HOWARD CAMPUS ALONG PRINCESS ALICE AVENUE, TURN LEFT INTO RICK TURNER, LEFT INTO UMBILO, LEFT INTO BEREA ROAD

REIDRI FROM HOWARD CAMPUS ALONG PRINCESS ALICE AVENUE, TORK LEFT INTO RICK TURNER, LEFT INTO UMBILO, LEFT INTO BEREA ROAD RIGHT TO 234 ESSENWOOD ROAD (RESIDENCE).

DERBY STREET: 13 DERBY STREET – LEFT INTO DR. YUSUF DADOO STREET INTO ANTON LEMBEDE STREET, STRAIGHT INTO KHUZIMPI SHEZI ROAD, RIGHT INTO RICK TURNER AVENUE, TURN RIGHT INTO PRINCESS ALICE AVENUE TO JUBILEE HALL BUS STOP, HOWARD CAMPUS.

RETURN FROM HOWARD CAMPUS ALONG PRINCESS ALICE AVENUE, TURN LEFT INTO RICK TURNER, LEFT INTO UMBILO ROAD, RIGHT INTO BEREA INTO WARWICK, TURN RIGHT INTO ALICE STREET, LEFT INTO ALBERT STREET, RIGHT T03 DERBY STREET.

NEW COMPLEX: 44 BOWEN AVENUE – FROM BUS STOP ON BOWAN AVENUE, TURN RIGHT INTO GROSVENOR ROAD, TURN RIGHT INTO RICK TURNER

ROAD, TURN LEFT INTO PRINCESS ALICE AVENUE TO JUBILEE HALL BUS STOP, HOWARD CAMPUS.
RETURN VIA SAME ROUTE.
WAKESLEIGH; 157 WAKESLEIGH ROAD – PICK-UP AT LAYBY NEXT TO THE RESIDENCE - ALONG WAKESLEIGH ROAD INTO VUSI MZIMELA ROAD, TURN

RIGHT INTO RICK TURNER, TAKE FOURTH LEFT INTO PRINCESS ALIVE AVENUE, TO JUBILEE HALL BUS STOP, HOWARD CAMPUS RETURN VIA SAME ROUTE.

INTERCAMPUS (WESTVILLE TO HOWARD) - FROM WESTVILLE CAMPUS FOLLOW UNIVERSITY ROAD, TURN RIGHT ONTO KING CETSHWAYO HIGHWAY, TURN RIGHT INTO VUSI MZIMELA ROAD, TURN LEFT INTO MARY THIPE STREET, TURN RIGHT INTO SPORT ROAD, TURN LEFT INTO DALE ROAD, TURN RIGHT INTO QUEEN ELIZABETH AVENUE, TURN RIGHT INTO GATE NO2 INTO HOWARD CAMPUS. RETURN VIA SAME ROUTE.

NB: FOOT NOTE TO ALL ROUTES SPECIFIED IN THIS ANNEXURE:

BETWEEN 18H00 AND 07H00 ALL ROUTES AS SPECIFIED IN THIS ANNEXURE, SHALL OPERATE ALONG THE PRESCRIBED ROUTES, TO AND FROM HOWARD COLLEGE ALONG RICK TURNER ROAD ONLY.

BETWEEN 07H00 AND 18H00 ALL RESIDENCE ROUTES AS SPECIFIED IN THIS ANNEXURE, SHALL TERMINATE AND DEPART FROM THE JUBILEE HALL

BUS STOP ONLY.
CHARTER SERVICE IN TERMS OF SECTION 1 (VI) OF ACT 22, OF 2000:
FROM PLACE OF BUSINESS AT 254 RICHMOND ROAD, MARIANHILL, PINETOWN FROM WHERE THE VEHICLE WILL BE DISPATCHED TO A PREARRANGED PICK-UP POINT WITHIN THE PROVINCE OF KWAZULU-NATAL AND FROM SUCH A POINT TO POINTS WITHIN THE REPUBLIC OF SOUTH
AFRICA AND RETURN TO THE PRE-ARRANGED PICK-UP POINTS.
RENDER A "CHARTER SERVICE" AS CONTEMPLATED BY CHAPTER 1 OF ACT NO. 5, OF 2009: NATIONAL LAND TRANSPORT ACT, 2009: MEANS A PUBLIC
TRANSPORT SERVICE OPERATED BY ROAD INVOLVING THE HIRE OF A VEHICLE AND A DRIVER FOR A JOURNEY AT A CHARGE ARRANGED
BEFOREHAND WITH THE OPERATOR, WHERE-



LGKZNG17-2019-JUL

REGION: ALL

1)	Application	Number:	APP0113076
----	-------------	---------	------------

Applicant: MARINPINE TRANSPORT (PTY) LTD **ID NO.** 1970/014849/07 3) Association: NOT AVAILABLE

Existing Licence Holder: NOT APPLICABLE **ID NO.** NOT APPLICABLE 5)

Type of application: NEW OPERATING LICENCE 7)

Vehicle Type: BUS 9)

Region: DURBAN WEST 11)

Gazette Number: LGKZNG17-2019-JUL 2)

Applicant Address: PO BOX 386 PINETOWN 4) 3600

Existing Licence Holder Address: NOT APPLICABLE 6)

Operating Licence Number: NOTAVAILABLE 8)

1 X 64 (SEATED) + 8 (STANDING) 10)

LGKZNG17-2019-JUL

REGION: ALL

12.1 KZPRERC2782673 - VARIOUS BUS ROUTES - MARINPINE TRANSPORT - UNIVERSITY ROUTES

MARINPINE TRANSPORT (PTY) LTD TRADING AS OLYMPIC BUS LINES

ACUTT; 251 ANTON LEMBEDE STREET – (BUSES TO TERMINATE IN ANTON LEMBEDE ONLY) ALONG ANTON LEMBEDE INTO KHUZIMPI SHEZI ROAD (WILLIAMS ROAD) INTO SYDNEY ROAD, RIGHT INTO RICK TURNER AVENUE, TURN RIGHT INTO PRINCESS ALICE AVENUE TO JUBILEE HALL BUS STOP HOWARD CAMPUS

HOWARD CAMPUS.

RETURN FROM HOWARD CAMPUS JUBILEE HALL VIA PRINCESS ALICE AVENUE INTO RICK TURNER, LEFT INTO UMBILO ROAD, RIGHT INTO BEREA ROAD INTO WEST STREET RIGHT INTO MAHATMA GANDHI ROAD RIGHT INTO ANTON LEMBEDE TO TERMINATE A'251 ANTON LEMBEDE.

ANCHOR / PARKLEIGH; 82 DIAKONIA STREET – TURN ONTO JOSEPH MDULI STREET, LEFT INTO ANTON LEMBEDE, STRAIGHT INTO KHUZIMPI SHEZI ROAD (WILLIAMS ROAD)INTO SYDNEY ROAD, RIGHT INTO RICK TURNER AVENUE, TURN RIGHT INTO PRINCESS ALICE AVENUE TO JUBILEE HALL BUS STOP, HOWARD CAMPUS.

RETURN FROM HOWARD CAMPUS JUBILEE HALL BUS STOP VIA PRINCESS ALICE LEFT INTO RICK TURNER, LEFT INTO UMBILO, INTO BEREA ROAD INTO WARWICK AVENUE RIGHT INTO ALICE STREET RIGHT INTO YUSUF DADOO RIGHT INTO ANTON LEMBEDE INTO DIAKONA STREET TO TERMINATE AT 82 DIAKONA STREET

AT 82 DIAKONA STREET.

COLONIAL; 330 DOCTOR PIXLEY KASEME (WEST) STREET – ALONG PIXLEY KASEME, RIGHT INTO MAHATMA GANDHI ROAD, RIGHT INTO ANTON LEMBEDE, STRAIGHT INTO KHUZIMPI SHEZI ROAD, RIGHT INTO RICK TURNER AVENUE, TURN RIGHT INTO PRINCESS ALICE AVENUE TO JUBILEE HALL BUS STOP, HOWARD CAMPUS.

RETURN FROM HOWARD CAMPUS JUBILEE HALL BUS STOP VIA PRINCESS ALICE AVENUE, LEFT INTO RICK TURNER, LEFT INTO UMBILO, RIGHT INTO BEREA INTO DOCTOR PIXLEY KASEME (WEST) STREET TO TERMINATE AT330 DOCTOR PIXLEY KASEME STREET.

ESCOMBE / BEREA; 34 UMBILO ROAD – FROM TERMINUS 34 UMBILO ROAD, LEFT INTO BEREA STREET, LEFT INTO BULWER ROAD, RIGHT INTO RICK TURNER TURN RIGHT INTO PRINCESS ALICE AVENUE TO JUBILEE HALL BUS STOP, HOWARD CAMPUS.

RETURN FROM HOWARD CAMPUS JUBILEE HALL BUS STOP VIA PRINCESS ALICE AVENUE, LEFT INTO RICK TURNER, LEFT INTO UMBILO, TO

RETURN FROM HOWARD CAMPUS JUBILEE HALL BUS STOP VIA PRINCESS ALICE AVENUE, LEFT INTO RICK TURNER, LEFT INTO UMBILO, TO TERMINATE AT34 UMBILO ROAD.

CAMDEN; CORNER OF HUNT AND CHE GUEVARA STREET, BUS STOP – ALONG CHE GUEVARA ROAD, RIGHT INTO MAGWAZA MPHALALA, RIGHT INTO RICK TURNER ROAD, RIGHT INTO PRINCESS ALICE AVENUE TO JUBILEE HALL BUS STOP, HOWARD CAMPUS.

RETURN FROM HOWARD CAMPUS JUBILEE HALL BUS STOP VIA PRINCESS ALICE AVENUE, LEFT INTO RICK TURNER, LEFT INTO UMBILO, LEFT INTO CHE GUEVARA STREET TO BUS STOP AT THE CORNER OF HUNT AND CHE GUEVARA STREET.

SEABOARD; 57 ANTON LEMBEDE STREET – ALONG ANTON LEMBEDE STREET, STRAIGHT INTO KHUZIMPI SHEZI ROAD, RIGHT INTO RICK TURNER AVENUE, TURN RIGHT INTO PRINCESS ALICE AVENUE LEFT INTO RICK TURNER, LEFT INTO UMBILO ROAD, RIGHT INTO BEREA ROAD, INTO WEST STREET RIGHT INTO MAHATMA GANDHI ROAD RIGHT TO57 ANTON LEMBEDE STREET.

SAN SABLE: 84 HOSPITAL ROAD — DOWN HOSPITAL ROAD, RIGHT INTO RIGHT INTO RICK TURNER AVENUE FOLD RIGHT INTO RESET, STRAIGHT INTO RICK TURNER AVENUE FOLD RIGHT INTO RICK TURNER STREET, STRAIGHT INTO RICK TURNER SHEZI ROAD, RIGHT INTO RICK TURNER, LEFT INTO ANTON LEMBEDE STREET, STRAIGHT INTO RICK TURNER AVENUE TO JUBILEE THAN RIGHT INTO RICK TURNER AVENUE TO JUBILEE THAN RIGHT INTO RICK TURNER AVENUE TO JUBILEE HALL BUS STOP HOWARD.

KHUZIMPI SHEZI ROAD, RIGHT INTO RICK TURNER AVENUE, TURN RIGHT INTO PRINCESS ALIĆE AVENUE TO JUBILEE HALL BUS STOP, HOWARD

RETURN FROM HOWARD CAMPUS JUBILEE HALL BUS STOP ALONG PRINCESS ALIVE AVENUE LEFT INTI RICK TURNER, LEFT INTO UMBILO, RIGHT

INTO BEREA ROAD INTO WEST STREET RIGHT INTO MAHATMA GANDHI LEFT TOXA HOSPITAL ROAD.

LANDMARK; 393 DOCTOR PIXLEY KASEME STREET – ALONG DOCTOR PIXLEY KASEME STREET, RIGHT INTO MAHATMA GANDHI STREET, INTO ANTON

LEMBEDE STREET, STRAIGHT INTO KHUZIMPI SHEZI ROAD, RIGHT INTO RICK TURNER AVENUE, TURN RIGHT INTO PRINCESS ALICE AVENUE TO JUBILEE HALL BUS STOP, HOWARD CAMPUS .
RETURN FROM HOWARD CAMPUS JUBILEE HALL BUS STOP ALONG PRINCESS ALICE AVENUE, LEFT INTO RICK TURNER, LEFT INTO UMBILO, RIGHT

INTO BEREA ROAD INTO DOCTOR PIXLEY KASEME STREET TO RESIDENCE AT393 DOCTOR PIXLEY KASEME STREET.
RESERVOIR HEIGHTS; BUS STOP AT MOUNT BATTEN DRIVE LAYBY OPPOSITE POLICE STATION AND WINCHESTER ROAD-DOWN MT. BATTEN DRIVE,
TURN RIGHT ON TO THE N2, LEFT ONTO THE N3, LEFT AT SHERWOOD OFF RAMP, FOLLOW KING CETSHWAYO HIGHWAY, TURN RIGHT INTO CATO MANOR GARDENS, LEFT INTO RICK TURNER ROAD, TURN RIGHT INTO PRINCESS ALICE AVENUE TO JUBILEE HALL BUS STOP, HOWARD. RETURN VIA SAME ROUTE.

ASPARAVICTORIA HEIGHTS; AT204 YUSUF DADOO STREET, BUS STOP- DOWN YUSUF DADOO STREET, TURN RIGHT INTO ANTON LEMBEDE, STRAIGHT INTO KHUZIMPI SHEZI ROAD, RIGHT INTO RICK TURNER AVENUE, TURN RIGHT INTO PRINCESS ALICE AVENUE TO JUBILEE HALL BUS STOP HOWARD CAMPUS.

RETURN FROM HOWARD CAMPUS JUBILEE BUS STOP ALONG PRINCESS ALICE AVENUE, LEFT INTO RICK TURNER, LEFT INTO UMBILO, RIGHT INTO BEREA ROAD LEFT INTO WARWICK AVENUE, RIGHT INTO ALICE STREET, RIGHT T0204 YUSUF DADOO STREET BUS STOP.
DISNEY HEIGHTS; 201 SPARKS ROAD – FROM SPARKS ROAD LEFT TO RANDLES ROAD, KEEP RIGHT AT WATERFALL ROAD, TURN LEFT INTO KING CETSHWAYO HIGHWAY, FOLLOW ROAD TO THE RIGHT, TURN LEFT AT RICK TURNER ROAD, TURN RIGHT INTO PRINCESS ALICE AVENUE TO JUBILEE HALL BUS STOP, HOWARD CAMPUS.

RETURN VIA SAME ROUTE.
ESSENWOOD: - 234 ESSENWOOD ROAD – ALONG ESSENWOOD ROAD, TURN LEFT INTO VAUSE ROAD, RIGHT INTO OVERPORT DRIVE, TURN RIGHT INTO PROBLEM MKHIZE BECOMES BULWER, TURN RIGHT INTO RICK TURNER ROAD, TURN RIGHT INTO PRINCESS ALICE AVENUE, TO JUBILEE HALL

BUS STOP, HOWARD CAMPUS. RETURN FROM HOWARD CAMPUS ALONG PRINCESS ALICE AVENUE, TURN LEFT INTO RICK TURNER, LEFT INTO UMBILO, LEFT INTO BEREA ROAD

REIDRI FROM HOWARD CAMPUS ALONG PRINCESS ALICE AVENUE, TORK LEFT INTO RICK TURNER, LEFT INTO UMBILO, LEFT INTO BEREA ROAD RIGHT TO 234 ESSENWOOD ROAD (RESIDENCE).

DERBY STREET: 13 DERBY STREET – LEFT INTO DR. YUSUF DADOO STREET INTO ANTON LEMBEDE STREET, STRAIGHT INTO KHUZIMPI SHEZI ROAD, RIGHT INTO RICK TURNER AVENUE, TURN RIGHT INTO PRINCESS ALICE AVENUE TO JUBILEE HALL BUS STOP, HOWARD CAMPUS.

RETURN FROM HOWARD CAMPUS ALONG PRINCESS ALICE AVENUE, TURN LEFT INTO RICK TURNER, LEFT INTO UMBILO ROAD, RIGHT INTO BEREA INTO WARWICK, TURN RIGHT INTO ALICE STREET, LEFT INTO ALBERT STREET, RIGHT T03 DERBY STREET.

NEW COMPLEX: 44 BOWEN AVENUE – FROM BUS STOP ON BOWAN AVENUE, TURN RIGHT INTO GROSVENOR ROAD, TURN RIGHT INTO RICK TURNER

ROAD, TURN LEFT INTO PRINCESS ALICE AVENUE TO JUBILEE HALL BUS STOP, HOWARD CAMPUS.
RETURN VIA SAME ROUTE.
WAKESLEIGH; 157 WAKESLEIGH ROAD – PICK-UP AT LAYBY NEXT TO THE RESIDENCE - ALONG WAKESLEIGH ROAD INTO VUSI MZIMELA ROAD, TURN

RIGHT INTO RICK TURNER, TAKE FOURTH LEFT INTO PRINCESS ALIVE AVENUE, TO JUBILEE HALL BUS STOP, HOWARD CAMPUS RETURN VIA SAME ROUTE.

INTERCAMPUS (WESTVILLE TO HOWARD) - FROM WESTVILLE CAMPUS FOLLOW UNIVERSITY ROAD, TURN RIGHT ONTO KING CETSHWAYO HIGHWAY, TURN RIGHT INTO VUSI MZIMELA ROAD, TURN LEFT INTO MARY THIPE STREET, TURN RIGHT INTO SPORT ROAD, TURN LEFT INTO DALE ROAD, TURN RIGHT INTO QUEEN ELIZABETH AVENUE, TURN RIGHT INTO GATE NO2 INTO HOWARD CAMPUS. RETURN VIA SAME ROUTE.

NB: FOOT NOTE TO ALL ROUTES SPECIFIED IN THIS ANNEXURE:

BETWEEN 18H00 AND 07H00 ALL ROUTES AS SPECIFIED IN THIS ANNEXURE, SHALL OPERATE ALONG THE PRESCRIBED ROUTES, TO AND FROM HOWARD COLLEGE ALONG RICK TURNER ROAD ONLY.

BETWEEN 07H00 AND 18H00 ALL RESIDENCE ROUTES AS SPECIFIED IN THIS ANNEXURE, SHALL TERMINATE AND DEPART FROM THE JUBILEE HALL

BUS STOP ONLY.
CHARTER SERVICE IN TERMS OF SECTION 1 (VI) OF ACT 22, OF 2000:
FROM PLACE OF BUSINESS AT 254 RICHMOND ROAD, MARIANHILL, PINETOWN FROM WHERE THE VEHICLE WILL BE DISPATCHED TO A PREARRANGED PICK-UP POINT WITHIN THE PROVINCE OF KWAZULU-NATAL AND FROM SUCH A POINT TO POINTS WITHIN THE REPUBLIC OF SOUTH
AFRICA AND RETURN TO THE PRE-ARRANGED PICK-UP POINTS.
RENDER A "CHARTER SERVICE" AS CONTEMPLATED BY CHAPTER 1 OF ACT NO. 5, OF 2009: NATIONAL LAND TRANSPORT ACT, 2009: MEANS A PUBLIC
TRANSPORT SERVICE OPERATED BY ROAD INVOLVING THE HIRE OF A VEHICLE AND A DRIVER FOR A JOURNEY AT A CHARGE ARRANGED
BEFOREHAND WITH THE OPERATOR, WHERE-



LGKZNG17-2019-JUL

REGION: ALL

1)	Application	Number: APP0113085	:

Applicant: MARINPINE TRANSPORT (PTY) LTD **ID NO.** 1970/014849/07 3) Association: NOT AVAILABLE

Existing Licence Holder: NOT APPLICABLE **ID NO.** NOT APPLICABLE 5)

Type of application: NEW OPERATING LICENCE 7)

Vehicle Type: BUS 9)

Region: DURBAN WEST 11)

Gazette Number: LGKZNG17-2019-JUL 2)

Applicant Address: PO BOX 386 PINETOWN 4) 3600

Existing Licence Holder Address: NOT APPLICABLE 6)

Operating Licence Number: NOTAVAILABLE 8)

1 X 64 (SEATED) + 8 (STANDING) 10)



LGKZNG17-2019-JUL

REGION: ALL

12.1 KZPRERC2782673 - VARIOUS BUS ROUTES - MARINPINE TRANSPORT - UNIVERSITY ROUTES

MARINPINE TRANSPORT (PTY) LTD TRADING AS OLYMPIC BUS LINES

ACUTT; 251 ANTON LEMBEDE STREET – (BUSES TO TERMINATE IN ANTON LEMBEDE ONLY) ALONG ANTON LEMBEDE INTO KHUZIMPI SHEZI ROAD (WILLIAMS ROAD) INTO SYDNEY ROAD, RIGHT INTO RICK TURNER AVENUE, TURN RIGHT INTO PRINCESS ALICE AVENUE TO JUBILEE HALL BUS STOP HOWARD CAMPUS

HOWARD CAMPUS.

RETURN FROM HOWARD CAMPUS JUBILEE HALL VIA PRINCESS ALICE AVENUE INTO RICK TURNER, LEFT INTO UMBILO ROAD, RIGHT INTO BEREA ROAD INTO WEST STREET RIGHT INTO MAHATMA GANDHI ROAD RIGHT INTO ANTON LEMBEDE TO TERMINATE A'251 ANTON LEMBEDE.

ANCHOR / PARKLEIGH; 82 DIAKONIA STREET – TURN ONTO JOSEPH MDULI STREET, LEFT INTO ANTON LEMBEDE, STRAIGHT INTO KHUZIMPI SHEZI ROAD (WILLIAMS ROAD)INTO SYDNEY ROAD, RIGHT INTO RICK TURNER AVENUE, TURN RIGHT INTO PRINCESS ALICE AVENUE TO JUBILEE HALL BUS STOP, HOWARD CAMPUS.

RETURN FROM HOWARD CAMPUS JUBILEE HALL BUS STOP VIA PRINCESS ALICE LEFT INTO RICK TURNER, LEFT INTO UMBILO, INTO BEREA ROAD INTO WARWICK AVENUE RIGHT INTO ALICE STREET RIGHT INTO YUSUF DADOO RIGHT INTO ANTON LEMBEDE INTO DIAKONA STREET TO TERMINATE AT 82 DIAKONA STREET

AT 82 DIAKONA STREET.

COLONIAL; 330 DOCTOR PIXLEY KASEME (WEST) STREET – ALONG PIXLEY KASEME, RIGHT INTO MAHATMA GANDHI ROAD, RIGHT INTO ANTON LEMBEDE, STRAIGHT INTO KHUZIMPI SHEZI ROAD, RIGHT INTO RICK TURNER AVENUE, TURN RIGHT INTO PRINCESS ALICE AVENUE TO JUBILEE HALL BUS STOP, HOWARD CAMPUS.

RETURN FROM HOWARD CAMPUS JUBILEE HALL BUS STOP VIA PRINCESS ALICE AVENUE, LEFT INTO RICK TURNER, LEFT INTO UMBILO, RIGHT INTO BEREA INTO DOCTOR PIXLEY KASEME (WEST) STREET TO TERMINATE AT330 DOCTOR PIXLEY KASEME STREET.

ESCOMBE / BEREA; 34 UMBILO ROAD – FROM TERMINUS 34 UMBILO ROAD, LEFT INTO BEREA STREET, LEFT INTO BULWER ROAD, RIGHT INTO RICK TURNER TURN RIGHT INTO PRINCESS ALICE AVENUE TO JUBILEE HALL BUS STOP, HOWARD CAMPUS.

RETURN FROM HOWARD CAMPUS JUBILEE HALL BUS STOP VIA PRINCESS ALICE AVENUE, LEFT INTO RICK TURNER, LEFT INTO UMBILO, TO

RETURN FROM HOWARD CAMPUS JUBILEE HALL BUS STOP VIA PRINCESS ALICE AVENUE, LEFT INTO RICK TURNER, LEFT INTO UMBILO, TO TERMINATE AT34 UMBILO ROAD.

CAMDEN; CORNER OF HUNT AND CHE GUEVARA STREET, BUS STOP – ALONG CHE GUEVARA ROAD, RIGHT INTO MAGWAZA MPHALALA, RIGHT INTO RICK TURNER ROAD, RIGHT INTO PRINCESS ALICE AVENUE TO JUBILEE HALL BUS STOP, HOWARD CAMPUS.

RETURN FROM HOWARD CAMPUS JUBILEE HALL BUS STOP VIA PRINCESS ALICE AVENUE, LEFT INTO RICK TURNER, LEFT INTO UMBILO, LEFT INTO CHE GUEVARA STREET TO BUS STOP AT THE CORNER OF HUNT AND CHE GUEVARA STREET.

SEABOARD; 57 ANTON LEMBEDE STREET – ALONG ANTON LEMBEDE STREET, STRAIGHT INTO KHUZIMPI SHEZI ROAD, RIGHT INTO RICK TURNER AVENUE, TURN RIGHT INTO PRINCESS ALICE AVENUE LEFT INTO RICK TURNER, LEFT INTO UMBILO ROAD, RIGHT INTO BEREA ROAD, INTO WEST STREET RIGHT INTO MAHATMA GANDHI ROAD RIGHT TO57 ANTON LEMBEDE STREET.

SAN SABLE: 84 HOSPITAL ROAD — DOWN HOSPITAL ROAD, RIGHT INTO RIGHT INTO RICK TURNER AVENUE FOLD RIGHT INTO RESET, STRAIGHT INTO RICK TURNER AVENUE FOLD RIGHT INTO RICK TURNER STREET, STRAIGHT INTO RICK TURNER SHEZI ROAD, RIGHT INTO RICK TURNER, LEFT INTO ANTON LEMBEDE STREET, STRAIGHT INTO RICK TURNER AVENUE TO JUBILEE THAN RIGHT INTO RICK TURNER AVENUE TO JUBILEE THAN RIGHT INTO RICK TURNER AVENUE TO JUBILEE HALL BUS STOP HOWARD. KHUZIMPI SHEZI ROAD, RIGHT INTO RICK TURNER AVENUE, TURN RIGHT INTO PRINCESS ALIĆE AVENUE TO JUBILEE HALL BUS STOP, HOWARD

RETURN FROM HOWARD CAMPUS JUBILEE HALL BUS STOP ALONG PRINCESS ALIVE AVENUE LEFT INTI RICK TURNER, LEFT INTO UMBILO, RIGHT

INTO BEREA ROAD INTO WEST STREET RIGHT INTO MAHATMA GANDHI LEFT TOXA HOSPITAL ROAD.

LANDMARK; 393 DOCTOR PIXLEY KASEME STREET – ALONG DOCTOR PIXLEY KASEME STREET, RIGHT INTO MAHATMA GANDHI STREET, INTO ANTON

LEMBEDE STREET, STRAIGHT INTO KHUZIMPI SHEZI ROAD, RIGHT INTO RICK TURNER AVENUE, TURN RIGHT INTO PRINCESS ALICE AVENUE TO

JUBILEE HALL BUS STOP, HOWARD CAMPUS .
RETURN FROM HOWARD CAMPUS JUBILEE HALL BUS STOP ALONG PRINCESS ALICE AVENUE, LEFT INTO RICK TURNER, LEFT INTO UMBILO, RIGHT

INTO BEREA ROAD INTO DOCTOR PIXLEY KASEME STREET TO RESIDENCE AT393 DOCTOR PIXLEY KASEME STREET.
RESERVOIR HEIGHTS; BUS STOP AT MOUNT BATTEN DRIVE LAYBY OPPOSITE POLICE STATION AND WINCHESTER ROAD-DOWN MT. BATTEN DRIVE,
TURN RIGHT ON TO THE N2, LEFT ONTO THE N3, LEFT AT SHERWOOD OFF RAMP, FOLLOW KING CETSHWAYO HIGHWAY, TURN RIGHT INTO CATO MANOR GARDENS, LEFT INTO RICK TURNER ROAD, TURN RIGHT INTO PRINCESS ALICE AVENUE TO JUBILEE HALL BUS STOP, HOWARD. RETURN VIA SAME ROUTE.

ASPARAVICTORIA HEIGHTS; AT204 YUSUF DADOO STREET, BUS STOP- DOWN YUSUF DADOO STREET, TURN RIGHT INTO ANTON LEMBEDE, STRAIGHT INTO KHUZIMPI SHEZI ROAD, RIGHT INTO RICK TURNER AVENUE, TURN RIGHT INTO PRINCESS ALICE AVENUE TO JUBILEE HALL BUS STOP HOWARD CAMPUS.

RETURN FROM HOWARD CAMPUS JUBILEE BUS STOP ALONG PRINCESS ALICE AVENUE, LEFT INTO RICK TURNER, LEFT INTO UMBILO, RIGHT INTO BEREA ROAD LEFT INTO WARWICK AVENUE, RIGHT INTO ALICE STREET, RIGHT T0204 YUSUF DADOO STREET BUS STOP.
DISNEY HEIGHTS; 201 SPARKS ROAD – FROM SPARKS ROAD LEFT TO RANDLES ROAD, KEEP RIGHT AT WATERFALL ROAD, TURN LEFT INTO KING CETSHWAYO HIGHWAY, FOLLOW ROAD TO THE RIGHT, TURN LEFT AT RICK TURNER ROAD, TURN RIGHT INTO PRINCESS ALICE AVENUE TO JUBILEE HALL BUS STOP, HOWARD CAMPUS.

RETURN VIA SAME ROUTE.
ESSENWOOD: - 234 ESSENWOOD ROAD – ALONG ESSENWOOD ROAD, TURN LEFT INTO VAUSE ROAD, RIGHT INTO OVERPORT DRIVE, TURN RIGHT INTO PROBLEM MKHIZE BECOMES BULWER, TURN RIGHT INTO RICK TURNER ROAD, TURN RIGHT INTO PRINCESS ALICE AVENUE, TO JUBILEE HALL

BUS STOP, HOWARD CAMPUS. RETURN FROM HOWARD CAMPUS ALONG PRINCESS ALICE AVENUE, TURN LEFT INTO RICK TURNER, LEFT INTO UMBILO, LEFT INTO BEREA ROAD

REIDRI FROM HOWARD CAMPUS ALONG PRINCESS ALICE AVENUE, TORK LEFT INTO RICK TURNER, LEFT INTO UMBILO, LEFT INTO BEREA ROAD RIGHT TO 234 ESSENWOOD ROAD (RESIDENCE).

DERBY STREET: 13 DERBY STREET – LEFT INTO DR. YUSUF DADOO STREET INTO ANTON LEMBEDE STREET, STRAIGHT INTO KHUZIMPI SHEZI ROAD, RIGHT INTO RICK TURNER AVENUE, TURN RIGHT INTO PRINCESS ALICE AVENUE TO JUBILEE HALL BUS STOP, HOWARD CAMPUS.

RETURN FROM HOWARD CAMPUS ALONG PRINCESS ALICE AVENUE, TURN LEFT INTO RICK TURNER, LEFT INTO UMBILO ROAD, RIGHT INTO BEREA INTO WARWICK, TURN RIGHT INTO ALICE STREET, LEFT INTO ALBERT STREET, RIGHT T03 DERBY STREET.

NEW COMPLEX: 44 BOWEN AVENUE – FROM BUS STOP ON BOWAN AVENUE, TURN RIGHT INTO GROSVENOR ROAD, TURN RIGHT INTO RICK TURNER

ROAD, TURN LEFT INTO PRINCESS ALICE AVENUE TO JUBILEE HALL BUS STOP, HOWARD CAMPUS.
RETURN VIA SAME ROUTE.
WAKESLEIGH; 157 WAKESLEIGH ROAD – PICK-UP AT LAYBY NEXT TO THE RESIDENCE - ALONG WAKESLEIGH ROAD INTO VUSI MZIMELA ROAD, TURN

RIGHT INTO RICK TURNER, TAKE FOURTH LEFT INTO PRINCESS ALIVE AVENUE, TO JUBILEE HALL BUS STOP, HOWARD CAMPUS RETURN VIA SAME ROUTE.

INTERCAMPUS (WESTVILLE TO HOWARD) - FROM WESTVILLE CAMPUS FOLLOW UNIVERSITY ROAD, TURN RIGHT ONTO KING CETSHWAYO HIGHWAY, TURN RIGHT INTO VUSI MZIMELA ROAD, TURN LEFT INTO MARY THIPE STREET, TURN RIGHT INTO SPORT ROAD, TURN LEFT INTO DALE ROAD, TURN RIGHT INTO QUEEN ELIZABETH AVENUE, TURN RIGHT INTO GATE NO2 INTO HOWARD CAMPUS. RETURN VIA SAME ROUTE.

NB: FOOT NOTE TO ALL ROUTES SPECIFIED IN THIS ANNEXURE:

BETWEEN 18H00 AND 07H00 ALL ROUTES AS SPECIFIED IN THIS ANNEXURE, SHALL OPERATE ALONG THE PRESCRIBED ROUTES, TO AND FROM HOWARD COLLEGE ALONG RICK TURNER ROAD ONLY.

BETWEEN 07H00 AND 18H00 ALL RESIDENCE ROUTES AS SPECIFIED IN THIS ANNEXURE, SHALL TERMINATE AND DEPART FROM THE JUBILEE HALL

BUS STOP ONLY.
CHARTER SERVICE IN TERMS OF SECTION 1 (VI) OF ACT 22, OF 2000:
FROM PLACE OF BUSINESS AT 254 RICHMOND ROAD, MARIANHILL, PINETOWN FROM WHERE THE VEHICLE WILL BE DISPATCHED TO A PREARRANGED PICK-UP POINT WITHIN THE PROVINCE OF KWAZULU-NATAL AND FROM SUCH A POINT TO POINTS WITHIN THE REPUBLIC OF SOUTH
AFRICA AND RETURN TO THE PRE-ARRANGED PICK-UP POINTS.
RENDER A "CHARTER SERVICE" AS CONTEMPLATED BY CHAPTER 1 OF ACT NO. 5, OF 2009: NATIONAL LAND TRANSPORT ACT, 2009: MEANS A PUBLIC
TRANSPORT SERVICE OPERATED BY ROAD INVOLVING THE HIRE OF A VEHICLE AND A DRIVER FOR A JOURNEY AT A CHARGE ARRANGED
BEFOREHAND WITH THE OPERATOR, WHERE-



LGKZNG17-2019-JUL

REGION: ALL

1)	Application	Number:	APP0113115
----	-------------	---------	------------

3) Applicant: MARINPINE TRANSPORT (PTY) LTD ID NO. 1970/014849/07
Association: NOT AVAILABLE

5) Existing Licence Holder: NOT APPLICABLE ID NO. NOT APPLICABLE

7) Type of application: NEW OPERATING LICENCE

9) Vehicle Type: BUS

11) Region: DURBAN WEST

2) Gazette Number: LGKZNG17-2019-JUL

4) Applicant Address: PO BOX 386 PINETOWN 3600

6) Existing Licence Holder Address: NOT APPLICABLE

8) Operating Licence Number: NOTAVAILABLE

10) 1 X 64 (SEATED) + 8 (STANDING)



LGKZNG17-2019-JUL

REGION: ALL

12.1 KZPRERC2782673 - VARIOUS BUS ROUTES - MARINPINE TRANSPORT - UNIVERSITY ROUTES

MARINPINE TRANSPORT (PTY) LTD TRADING AS OLYMPIC BUS LINES

ACUTT; 251 ANTON LEMBEDE STREET – (BUSES TO TERMINATE IN ANTON LEMBEDE ONLY) ALONG ANTON LEMBEDE INTO KHUZIMPI SHEZI ROAD (WILLIAMS ROAD) INTO SYDNEY ROAD, RIGHT INTO RICK TURNER AVENUE, TURN RIGHT INTO PRINCESS ALICE AVENUE TO JUBILEE HALL BUS STOP HOWARD CAMPUS

HOWARD CAMPUS.

RETURN FROM HOWARD CAMPUS JUBILEE HALL VIA PRINCESS ALICE AVENUE INTO RICK TURNER, LEFT INTO UMBILO ROAD, RIGHT INTO BEREA ROAD INTO WEST STREET RIGHT INTO MAHATMA GANDHI ROAD RIGHT INTO ANTON LEMBEDE TO TERMINATE A'251 ANTON LEMBEDE.

ANCHOR / PARKLEIGH; 82 DIAKONIA STREET – TURN ONTO JOSEPH MDULI STREET, LEFT INTO ANTON LEMBEDE, STRAIGHT INTO KHUZIMPI SHEZI ROAD (WILLIAMS ROAD)INTO SYDNEY ROAD, RIGHT INTO RICK TURNER AVENUE, TURN RIGHT INTO PRINCESS ALICE AVENUE TO JUBILEE HALL BUS STOP, HOWARD CAMPUS.

RETURN FROM HOWARD CAMPUS JUBILEE HALL BUS STOP VIA PRINCESS ALICE LEFT INTO RICK TURNER, LEFT INTO UMBILO, INTO BEREA ROAD INTO WARWICK AVENUE RIGHT INTO ALICE STREET RIGHT INTO YUSUF DADOO RIGHT INTO ANTON LEMBEDE INTO DIAKONA STREET TO TERMINATE AT 82 DIAKONA STREET

AT 82 DIAKONA STREET.

COLONIAL; 330 DOCTOR PIXLEY KASEME (WEST) STREET – ALONG PIXLEY KASEME, RIGHT INTO MAHATMA GANDHI ROAD, RIGHT INTO ANTON LEMBEDE, STRAIGHT INTO KHUZIMPI SHEZI ROAD, RIGHT INTO RICK TURNER AVENUE, TURN RIGHT INTO PRINCESS ALICE AVENUE TO JUBILEE HALL BUS STOP, HOWARD CAMPUS.

RETURN FROM HOWARD CAMPUS JUBILEE HALL BUS STOP VIA PRINCESS ALICE AVENUE, LEFT INTO RICK TURNER, LEFT INTO UMBILO, RIGHT INTO BEREA INTO DOCTOR PIXLEY KASEME (WEST) STREET TO TERMINATE AT330 DOCTOR PIXLEY KASEME STREET.

ESCOMBE / BEREA; 34 UMBILO ROAD – FROM TERMINUS 34 UMBILO ROAD, LEFT INTO BEREA STREET, LEFT INTO BULWER ROAD, RIGHT INTO RICK TURNER TURN RIGHT INTO PRINCESS ALICE AVENUE TO JUBILEE HALL BUS STOP, HOWARD CAMPUS.

RETURN FROM HOWARD CAMPUS JUBILEE HALL BUS STOP VIA PRINCESS ALICE AVENUE, LEFT INTO RICK TURNER, LEFT INTO UMBILO, TO

RETURN FROM HOWARD CAMPUS JUBILEE HALL BUS STOP VIA PRINCESS ALICE AVENUE, LEFT INTO RICK TURNER, LEFT INTO UMBILO, TO TERMINATE AT34 UMBILO ROAD.

CAMDEN; CORNER OF HUNT AND CHE GUEVARA STREET, BUS STOP – ALONG CHE GUEVARA ROAD, RIGHT INTO MAGWAZA MPHALALA, RIGHT INTO RICK TURNER ROAD, RIGHT INTO PRINCESS ALICE AVENUE TO JUBILEE HALL BUS STOP, HOWARD CAMPUS.

RETURN FROM HOWARD CAMPUS JUBILEE HALL BUS STOP VIA PRINCESS ALICE AVENUE, LEFT INTO RICK TURNER, LEFT INTO UMBILO, LEFT INTO CHE GUEVARA STREET TO BUS STOP AT THE CORNER OF HUNT AND CHE GUEVARA STREET.

SEABOARD; 57 ANTON LEMBEDE STREET – ALONG ANTON LEMBEDE STREET, STRAIGHT INTO KHUZIMPI SHEZI ROAD, RIGHT INTO RICK TURNER AVENUE, TURN RIGHT INTO PRINCESS ALICE AVENUE LEFT INTO RICK TURNER, LEFT INTO UMBILO ROAD, RIGHT INTO BEREA ROAD, INTO WEST STREET RIGHT INTO MAHATMA GANDHI ROAD RIGHT TO57 ANTON LEMBEDE STREET.

SAN SABLE: 84 HOSPITAL ROAD — DOWN HOSPITAL ROAD, RIGHT INTO RIGHT INTO RICK TURNER AVENUE FOLD RIGHT INTO RESET, STRAIGHT INTO RICK TURNER AVENUE FOLD RIGHT INTO RICK TURNER STREET, STRAIGHT INTO RICK TURNER SHEZI ROAD, RIGHT INTO RICK TURNER, LEFT INTO ANTON LEMBEDE STREET, STRAIGHT INTO RICK TURNER AVENUE TO JUBILEE THAN RIGHT INTO RICK TURNER AVENUE TO JUBILEE THAN RIGHT INTO RICK TURNER AVENUE TO JUBILEE HALL BUS STOP HOWARD.

KHUZIMPI SHEZI ROAD, RIGHT INTO RICK TURNER AVENUE, TURN RIGHT INTO PRINCESS ALIĆE AVENUE TO JUBILEE HALL BUS STOP, HOWARD

RETURN FROM HOWARD CAMPUS JUBILEE HALL BUS STOP ALONG PRINCESS ALIVE AVENUE LEFT INTI RICK TURNER, LEFT INTO UMBILO, RIGHT

INTO BEREA ROAD INTO WEST STREET RIGHT INTO MAHATMA GANDHI LEFT TOXA HOSPITAL ROAD.

LANDMARK; 393 DOCTOR PIXLEY KASEME STREET – ALONG DOCTOR PIXLEY KASEME STREET, RIGHT INTO MAHATMA GANDHI STREET, INTO ANTON

LEMBEDE STREET, STRAIGHT INTO KHUZIMPI SHEZI ROAD, RIGHT INTO RICK TURNER AVENUE, TURN RIGHT INTO PRINCESS ALICE AVENUE TO

JUBILEE HALL BUS STOP, HOWARD CAMPUS .
RETURN FROM HOWARD CAMPUS JUBILEE HALL BUS STOP ALONG PRINCESS ALICE AVENUE, LEFT INTO RICK TURNER, LEFT INTO UMBILO, RIGHT

INTO BEREA ROAD INTO DOCTOR PIXLEY KASEME STREET TO RESIDENCE AT393 DOCTOR PIXLEY KASEME STREET.
RESERVOIR HEIGHTS; BUS STOP AT MOUNT BATTEN DRIVE LAYBY OPPOSITE POLICE STATION AND WINCHESTER ROAD-DOWN MT. BATTEN DRIVE,
TURN RIGHT ON TO THE N2, LEFT ONTO THE N3, LEFT AT SHERWOOD OFF RAMP, FOLLOW KING CETSHWAYO HIGHWAY, TURN RIGHT INTO CATO MANOR GARDENS, LEFT INTO RICK TURNER ROAD, TURN RIGHT INTO PRINCESS ALICE AVENUE TO JUBILEE HALL BUS STOP, HOWARD. RETURN VIA SAME ROUTE.

ASPARAVICTORIA HEIGHTS; AT204 YUSUF DADOO STREET, BUS STOP- DOWN YUSUF DADOO STREET, TURN RIGHT INTO ANTON LEMBEDE, STRAIGHT INTO KHUZIMPI SHEZI ROAD, RIGHT INTO RICK TURNER AVENUE, TURN RIGHT INTO PRINCESS ALICE AVENUE TO JUBILEE HALL BUS STOP HOWARD CAMPUS.

RETURN FROM HOWARD CAMPUS JUBILEE BUS STOP ALONG PRINCESS ALICE AVENUE, LEFT INTO RICK TURNER, LEFT INTO UMBILO, RIGHT INTO BEREA ROAD LEFT INTO WARWICK AVENUE, RIGHT INTO ALICE STREET, RIGHT T0204 YUSUF DADOO STREET BUS STOP.
DISNEY HEIGHTS; 201 SPARKS ROAD – FROM SPARKS ROAD LEFT TO RANDLES ROAD, KEEP RIGHT AT WATERFALL ROAD, TURN LEFT INTO KING CETSHWAYO HIGHWAY, FOLLOW ROAD TO THE RIGHT, TURN LEFT AT RICK TURNER ROAD, TURN RIGHT INTO PRINCESS ALICE AVENUE TO JUBILEE HALL BUS STOP, HOWARD CAMPUS.

RETURN VIA SAME ROUTE.
ESSENWOOD: - 234 ESSENWOOD ROAD – ALONG ESSENWOOD ROAD, TURN LEFT INTO VAUSE ROAD, RIGHT INTO OVERPORT DRIVE, TURN RIGHT INTO PROBLEM MKHIZE BECOMES BULWER, TURN RIGHT INTO RICK TURNER ROAD, TURN RIGHT INTO PRINCESS ALICE AVENUE, TO JUBILEE HALL BUS STOP, HOWARD CAMPUS. RETURN FROM HOWARD CAMPUS ALONG PRINCESS ALICE AVENUE, TURN LEFT INTO RICK TURNER, LEFT INTO UMBILO, LEFT INTO BEREA ROAD

REIDRI FROM HOWARD CAMPUS ALONG PRINCESS ALICE AVENUE, TORK LEFT INTO RICK TURNER, LEFT INTO UMBILO, LEFT INTO BEREA ROAD RIGHT TO 234 ESSENWOOD ROAD (RESIDENCE).

DERBY STREET: 13 DERBY STREET – LEFT INTO DR. YUSUF DADOO STREET INTO ANTON LEMBEDE STREET, STRAIGHT INTO KHUZIMPI SHEZI ROAD, RIGHT INTO RICK TURNER AVENUE, TURN RIGHT INTO PRINCESS ALICE AVENUE TO JUBILEE HALL BUS STOP, HOWARD CAMPUS.

RETURN FROM HOWARD CAMPUS ALONG PRINCESS ALICE AVENUE, TURN LEFT INTO RICK TURNER, LEFT INTO UMBILO ROAD, RIGHT INTO BEREA INTO WARWICK, TURN RIGHT INTO ALICE STREET, LEFT INTO ALBERT STREET, RIGHT T03 DERBY STREET.

NEW COMPLEX: 44 BOWEN AVENUE – FROM BUS STOP ON BOWAN AVENUE, TURN RIGHT INTO GROSVENOR ROAD, TURN RIGHT INTO RICK TURNER

ROAD, TURN LEFT INTO PRINCESS ALICE AVENUE TO JUBILEE HALL BUS STOP, HOWARD CAMPUS.
RETURN VIA SAME ROUTE.
WAKESLEIGH; 157 WAKESLEIGH ROAD – PICK-UP AT LAYBY NEXT TO THE RESIDENCE - ALONG WAKESLEIGH ROAD INTO VUSI MZIMELA ROAD, TURN

RIGHT INTO RICK TURNER, TAKE FOURTH LEFT INTO PRINCESS ALIVE AVENUE, TO JUBILEE HALL BUS STOP, HOWARD CAMPUS RETURN VIA SAME ROUTE.

INTERCAMPUS (WESTVILLE TO HOWARD) - FROM WESTVILLE CAMPUS FOLLOW UNIVERSITY ROAD, TURN RIGHT ONTO KING CETSHWAYO HIGHWAY, TURN RIGHT INTO VUSI MZIMELA ROAD, TURN LEFT INTO MARY THIPE STREET, TURN RIGHT INTO SPORT ROAD, TURN LEFT INTO DALE ROAD, TURN RIGHT INTO QUEEN ELIZABETH AVENUE, TURN RIGHT INTO GATE NO2 INTO HOWARD CAMPUS. RETURN VIA SAME ROUTE.

NB: FOOT NOTE TO ALL ROUTES SPECIFIED IN THIS ANNEXURE:

BETWEEN 18H00 AND 07H00 ALL ROUTES AS SPECIFIED IN THIS ANNEXURE, SHALL OPERATE ALONG THE PRESCRIBED ROUTES, TO AND FROM HOWARD COLLEGE ALONG RICK TURNER ROAD ONLY.

BETWEEN 07H00 AND 18H00 ALL RESIDENCE ROUTES AS SPECIFIED IN THIS ANNEXURE, SHALL TERMINATE AND DEPART FROM THE JUBILEE HALL

BUS STOP ONLY.
CHARTER SERVICE IN TERMS OF SECTION 1 (VI) OF ACT 22, OF 2000:
FROM PLACE OF BUSINESS AT 254 RICHMOND ROAD, MARIANHILL, PINETOWN FROM WHERE THE VEHICLE WILL BE DISPATCHED TO A PREARRANGED PICK-UP POINT WITHIN THE PROVINCE OF KWAZULU-NATAL AND FROM SUCH A POINT TO POINTS WITHIN THE REPUBLIC OF SOUTH
AFRICA AND RETURN TO THE PRE-ARRANGED PICK-UP POINTS.
RENDER A "CHARTER SERVICE" AS CONTEMPLATED BY CHAPTER 1 OF ACT NO. 5, OF 2009: NATIONAL LAND TRANSPORT ACT, 2009: MEANS A PUBLIC
TRANSPORT SERVICE OPERATED BY ROAD INVOLVING THE HIRE OF A VEHICLE AND A DRIVER FOR A JOURNEY AT A CHARGE ARRANGED
BEFOREHAND WITH THE OPERATOR, WHERE-



LGKZNG17-2019-JUL

REGION: ALL

1)	Application Number: APP0113119

Applicant: MARINPINE TRANSPORT (PTY) LTD **ID NO.** 1970/014849/07 3) Association: NOT AVAILABLE

Existing Licence Holder: NOT APPLICABLE **ID NO.** NOT APPLICABLE 5)

Type of application: NEW OPERATING LICENCE 7)

Vehicle Type: BUS 9)

Region: DURBAN WEST 11)

Gazette Number: LGKZNG17-2019-JUL 2)

Applicant Address: PO BOX 386 PINETOWN 4) 3600

Existing Licence Holder Address: NOT APPLICABLE 6)

Operating Licence Number: NOTAVAILABLE 8)

1 X 65 (SEATED) + 14 (STANDING) 10)

LGKZNG17-2019-JUL

REGION: ALL

12.1 KZPRERC2782673 - VARIOUS BUS ROUTES - MARINPINE TRANSPORT - UNIVERSITY ROUTES

MARINPINE TRANSPORT (PTY) LTD TRADING AS OLYMPIC BUS LINES

ACUTT; 251 ANTON LEMBEDE STREET – (BUSES TO TERMINATE IN ANTON LEMBEDE ONLY) ALONG ANTON LEMBEDE INTO KHUZIMPI SHEZI ROAD (WILLIAMS ROAD) INTO SYDNEY ROAD, RIGHT INTO RICK TURNER AVENUE, TURN RIGHT INTO PRINCESS ALICE AVENUE TO JUBILEE HALL BUS STOP HOWARD CAMPUS

HOWARD CAMPUS.

RETURN FROM HOWARD CAMPUS JUBILEE HALL VIA PRINCESS ALICE AVENUE INTO RICK TURNER, LEFT INTO UMBILO ROAD, RIGHT INTO BEREA ROAD INTO WEST STREET RIGHT INTO MAHATMA GANDHI ROAD RIGHT INTO ANTON LEMBEDE TO TERMINATE A'251 ANTON LEMBEDE.

ANCHOR / PARKLEIGH; 82 DIAKONIA STREET – TURN ONTO JOSEPH MDULI STREET, LEFT INTO ANTON LEMBEDE, STRAIGHT INTO KHUZIMPI SHEZI ROAD (WILLIAMS ROAD)INTO SYDNEY ROAD, RIGHT INTO RICK TURNER AVENUE, TURN RIGHT INTO PRINCESS ALICE AVENUE TO JUBILEE HALL BUS STOP, HOWARD CAMPUS.

RETURN FROM HOWARD CAMPUS JUBILEE HALL BUS STOP VIA PRINCESS ALICE LEFT INTO RICK TURNER, LEFT INTO UMBILO, INTO BEREA ROAD INTO WARWICK AVENUE RIGHT INTO ALICE STREET RIGHT INTO YUSUF DADOO RIGHT INTO ANTON LEMBEDE INTO DIAKONA STREET TO TERMINATE AT 82 DIAKONA STREET

AT 82 DIAKONA STREET.

COLONIAL; 330 DOCTOR PIXLEY KASEME (WEST) STREET – ALONG PIXLEY KASEME, RIGHT INTO MAHATMA GANDHI ROAD, RIGHT INTO ANTON LEMBEDE, STRAIGHT INTO KHUZIMPI SHEZI ROAD, RIGHT INTO RICK TURNER AVENUE, TURN RIGHT INTO PRINCESS ALICE AVENUE TO JUBILEE HALL BUS STOP, HOWARD CAMPUS.

RETURN FROM HOWARD CAMPUS JUBILEE HALL BUS STOP VIA PRINCESS ALICE AVENUE, LEFT INTO RICK TURNER, LEFT INTO UMBILO, RIGHT INTO BEREA INTO DOCTOR PIXLEY KASEME (WEST) STREET TO TERMINATE AT330 DOCTOR PIXLEY KASEME STREET.

ESCOMBE / BEREA; 34 UMBILO ROAD – FROM TERMINUS 34 UMBILO ROAD, LEFT INTO BEREA STREET, LEFT INTO BULWER ROAD, RIGHT INTO RICK TURNER TURN RIGHT INTO PRINCESS ALICE AVENUE TO JUBILEE HALL BUS STOP, HOWARD CAMPUS.

RETURN FROM HOWARD CAMPUS JUBILEE HALL BUS STOP VIA PRINCESS ALICE AVENUE, LEFT INTO RICK TURNER, LEFT INTO UMBILO, TO

RETURN FROM HOWARD CAMPUS JUBILEE HALL BUS STOP VIA PRINCESS ALICE AVENUE, LEFT INTO RICK TURNER, LEFT INTO UMBILO, TO TERMINATE AT34 UMBILO ROAD.

CAMDEN; CORNER OF HUNT AND CHE GUEVARA STREET, BUS STOP – ALONG CHE GUEVARA ROAD, RIGHT INTO MAGWAZA MPHALALA, RIGHT INTO RICK TURNER ROAD, RIGHT INTO PRINCESS ALICE AVENUE TO JUBILEE HALL BUS STOP, HOWARD CAMPUS.

RETURN FROM HOWARD CAMPUS JUBILEE HALL BUS STOP VIA PRINCESS ALICE AVENUE, LEFT INTO RICK TURNER, LEFT INTO UMBILO, LEFT INTO CHE GUEVARA STREET TO BUS STOP AT THE CORNER OF HUNT AND CHE GUEVARA STREET.

SEABOARD; 57 ANTON LEMBEDE STREET – ALONG ANTON LEMBEDE STREET, STRAIGHT INTO KHUZIMPI SHEZI ROAD, RIGHT INTO RICK TURNER AVENUE, TURN RIGHT INTO PRINCESS ALICE AVENUE LEFT INTO RICK TURNER, LEFT INTO UMBILO ROAD, RIGHT INTO BEREA ROAD, INTO WEST STREET RIGHT INTO MAHATMA GANDHI ROAD RIGHT TO57 ANTON LEMBEDE STREET.

SAN SABLE: 84 HOSPITAL ROAD — DOWN HOSPITAL ROAD, RIGHT INTO RIGHT INTO RICK TURNER AVENUE FOLD RIGHT INTO RESET, STRAIGHT INTO RICK TURNER AVENUE FOLD RIGHT INTO RICK TURNER STREET, STRAIGHT INTO RICK TURNER SHEZI ROAD, RIGHT INTO RICK TURNER, LEFT INTO ANTON LEMBEDE STREET, STRAIGHT INTO RICK TURNER AVENUE TO JUBILEE THAN RIGHT INTO RICK TURNER AVENUE TO JUBILEE THAN RIGHT INTO RICK TURNER AVENUE TO JUBILEE HALL BUS STOP HOWARD.

KHUZIMPI SHEZI ROAD, RIGHT INTO RICK TURNER AVENUE, TURN RIGHT INTO PRINCESS ALIĆE AVENUE TO JUBILEE HALL BUS STOP, HOWARD

RETURN FROM HOWARD CAMPUS JUBILEE HALL BUS STOP ALONG PRINCESS ALIVE AVENUE LEFT INTI RICK TURNER, LEFT INTO UMBILO, RIGHT

INTO BEREA ROAD INTO WEST STREET RIGHT INTO MAHATMA GANDHI LEFT TOXA HOSPITAL ROAD.

LANDMARK; 393 DOCTOR PIXLEY KASEME STREET – ALONG DOCTOR PIXLEY KASEME STREET, RIGHT INTO MAHATMA GANDHI STREET, INTO ANTON

LEMBEDE STREET, STRAIGHT INTO KHUZIMPI SHEZI ROAD, RIGHT INTO RICK TURNER AVENUE, TURN RIGHT INTO PRINCESS ALICE AVENUE TO JUBILEE HALL BUS STOP, HOWARD CAMPUS .
RETURN FROM HOWARD CAMPUS JUBILEE HALL BUS STOP ALONG PRINCESS ALICE AVENUE, LEFT INTO RICK TURNER, LEFT INTO UMBILO, RIGHT

INTO BEREA ROAD INTO DOCTOR PIXLEY KASEME STREET TO RESIDENCE AT393 DOCTOR PIXLEY KASEME STREET.
RESERVOIR HEIGHTS; BUS STOP AT MOUNT BATTEN DRIVE LAYBY OPPOSITE POLICE STATION AND WINCHESTER ROAD-DOWN MT. BATTEN DRIVE,
TURN RIGHT ON TO THE N2, LEFT ONTO THE N3, LEFT AT SHERWOOD OFF RAMP, FOLLOW KING CETSHWAYO HIGHWAY, TURN RIGHT INTO CATO MANOR GARDENS, LEFT INTO RICK TURNER ROAD, TURN RIGHT INTO PRINCESS ALICE AVENUE TO JUBILEE HALL BUS STOP, HOWARD. RETURN VIA SAME ROUTE.

ASPARAVICTORIA HEIGHTS; AT204 YUSUF DADOO STREET, BUS STOP- DOWN YUSUF DADOO STREET, TURN RIGHT INTO ANTON LEMBEDE, STRAIGHT INTO KHUZIMPI SHEZI ROAD, RIGHT INTO RICK TURNER AVENUE, TURN RIGHT INTO PRINCESS ALICE AVENUE TO JUBILEE HALL BUS STOP HOWARD CAMPUS.

RETURN FROM HOWARD CAMPUS JUBILEE BUS STOP ALONG PRINCESS ALICE AVENUE, LEFT INTO RICK TURNER, LEFT INTO UMBILO, RIGHT INTO BEREA ROAD LEFT INTO WARWICK AVENUE, RIGHT INTO ALICE STREET, RIGHT T0204 YUSUF DADOO STREET BUS STOP.
DISNEY HEIGHTS; 201 SPARKS ROAD – FROM SPARKS ROAD LEFT TO RANDLES ROAD, KEEP RIGHT AT WATERFALL ROAD, TURN LEFT INTO KING CETSHWAYO HIGHWAY, FOLLOW ROAD TO THE RIGHT, TURN LEFT AT RICK TURNER ROAD, TURN RIGHT INTO PRINCESS ALICE AVENUE TO JUBILEE HALL BUS STOP, HOWARD CAMPUS.

RETURN VIA SAME ROUTE.
ESSENWOOD: - 234 ESSENWOOD ROAD – ALONG ESSENWOOD ROAD, TURN LEFT INTO VAUSE ROAD, RIGHT INTO OVERPORT DRIVE, TURN RIGHT INTO PROBLEM MKHIZE BECOMES BULWER, TURN RIGHT INTO RICK TURNER ROAD, TURN RIGHT INTO PRINCESS ALICE AVENUE, TO JUBILEE HALL BUS STOP, HOWARD CAMPUS. RETURN FROM HOWARD CAMPUS ALONG PRINCESS ALICE AVENUE, TURN LEFT INTO RICK TURNER, LEFT INTO UMBILO, LEFT INTO BEREA ROAD

REIDRI FROM HOWARD CAMPUS ALONG PRINCESS ALICE AVENUE, TORK LEFT INTO RICK TURNER, LEFT INTO UMBILO, LEFT INTO BEREA ROAD RIGHT TO 234 ESSENWOOD ROAD (RESIDENCE).

DERBY STREET: 13 DERBY STREET – LEFT INTO DR. YUSUF DADOO STREET INTO ANTON LEMBEDE STREET, STRAIGHT INTO KHUZIMPI SHEZI ROAD, RIGHT INTO RICK TURNER AVENUE, TURN RIGHT INTO PRINCESS ALICE AVENUE TO JUBILEE HALL BUS STOP, HOWARD CAMPUS.

RETURN FROM HOWARD CAMPUS ALONG PRINCESS ALICE AVENUE, TURN LEFT INTO RICK TURNER, LEFT INTO UMBILO ROAD, RIGHT INTO BEREA INTO WARWICK, TURN RIGHT INTO ALICE STREET, LEFT INTO ALBERT STREET, RIGHT T03 DERBY STREET.

NEW COMPLEX: 44 BOWEN AVENUE – FROM BUS STOP ON BOWAN AVENUE, TURN RIGHT INTO GROSVENOR ROAD, TURN RIGHT INTO RICK TURNER

ROAD, TURN LEFT INTO PRINCESS ALICE AVENUE TO JUBILEE HALL BUS STOP, HOWARD CAMPUS.
RETURN VIA SAME ROUTE.
WAKESLEIGH; 157 WAKESLEIGH ROAD – PICK-UP AT LAYBY NEXT TO THE RESIDENCE - ALONG WAKESLEIGH ROAD INTO VUSI MZIMELA ROAD, TURN

RIGHT INTO RICK TURNER, TAKE FOURTH LEFT INTO PRINCESS ALIVE AVENUE, TO JUBILEE HALL BUS STOP, HOWARD CAMPUS RETURN VIA SAME ROUTE.

INTERCAMPUS (WESTVILLE TO HOWARD) - FROM WESTVILLE CAMPUS FOLLOW UNIVERSITY ROAD, TURN RIGHT ONTO KING CETSHWAYO HIGHWAY, TURN RIGHT INTO VUSI MZIMELA ROAD, TURN LEFT INTO MARY THIPE STREET, TURN RIGHT INTO SPORT ROAD, TURN LEFT INTO DALE ROAD, TURN RIGHT INTO QUEEN ELIZABETH AVENUE, TURN RIGHT INTO GATE NO2 INTO HOWARD CAMPUS. RETURN VIA SAME ROUTE.

NB: FOOT NOTE TO ALL ROUTES SPECIFIED IN THIS ANNEXURE:

BETWEEN 18H00 AND 07H00 ALL ROUTES AS SPECIFIED IN THIS ANNEXURE, SHALL OPERATE ALONG THE PRESCRIBED ROUTES, TO AND FROM HOWARD COLLEGE ALONG RICK TURNER ROAD ONLY.

BETWEEN 07H00 AND 18H00 ALL RESIDENCE ROUTES AS SPECIFIED IN THIS ANNEXURE, SHALL TERMINATE AND DEPART FROM THE JUBILEE HALL

BUS STOP ONLY.
CHARTER SERVICE IN TERMS OF SECTION 1 (VI) OF ACT 22, OF 2000:
FROM PLACE OF BUSINESS AT 254 RICHMOND ROAD, MARIANHILL, PINETOWN FROM WHERE THE VEHICLE WILL BE DISPATCHED TO A PREARRANGED PICK-UP POINT WITHIN THE PROVINCE OF KWAZULU-NATAL AND FROM SUCH A POINT TO POINTS WITHIN THE REPUBLIC OF SOUTH
AFRICA AND RETURN TO THE PRE-ARRANGED PICK-UP POINTS.
RENDER A "CHARTER SERVICE" AS CONTEMPLATED BY CHAPTER 1 OF ACT NO. 5, OF 2009: NATIONAL LAND TRANSPORT ACT, 2009: MEANS A PUBLIC
TRANSPORT SERVICE OPERATED BY ROAD INVOLVING THE HIRE OF A VEHICLE AND A DRIVER FOR A JOURNEY AT A CHARGE ARRANGED
BEFOREHAND WITH THE OPERATOR, WHERE-



LGKZNG17-2019-JUL

REGION: ALL

- 3) Applicant: MARINPINE TRANSPORT (PTY) LTD ID NO. 1970/014849/07
 Association: NOT AVAILABLE
- 5) Existing Licence Holder: NOT APPLICABLE ID NO. NOT APPLICABLE
- 7) Type of application: NEW OPERATING LICENCE
- 9) Vehicle Type: BUS
- 11) Region: DURBAN WEST

- 2) Gazette Number: LGKZNG17-2019-JUL
- 4) Applicant Address: PO BOX 386 PINETOWN 3600
- 6) Existing Licence Holder Address: NOT APPLICABLE
- 8) Operating Licence Number: NOTAVAILABLE
- **10)** 1 X 64 (SEATED) + 8 (STANDING)



LGKZNG17-2019-JUL

REGION: ALL

12.1 KZPRERC2782673 - VARIOUS BUS ROUTES - MARINPINE TRANSPORT - UNIVERSITY ROUTES

MARINPINE TRANSPORT (PTY) LTD TRADING AS OLYMPIC BUS LINES

ACUTT; 251 ANTON LEMBEDE STREET – (BUSES TO TERMINATE IN ANTON LEMBEDE ONLY) ALONG ANTON LEMBEDE INTO KHUZIMPI SHEZI ROAD (WILLIAMS ROAD) INTO SYDNEY ROAD, RIGHT INTO RICK TURNER AVENUE, TURN RIGHT INTO PRINCESS ALICE AVENUE TO JUBILEE HALL BUS STOP HOWARD CAMPUS

HOWARD CAMPUS.

RETURN FROM HOWARD CAMPUS JUBILEE HALL VIA PRINCESS ALICE AVENUE INTO RICK TURNER, LEFT INTO UMBILO ROAD, RIGHT INTO BEREA ROAD INTO WEST STREET RIGHT INTO MAHATMA GANDHI ROAD RIGHT INTO ANTON LEMBEDE TO TERMINATE A'251 ANTON LEMBEDE.

ANCHOR / PARKLEIGH; 82 DIAKONIA STREET – TURN ONTO JOSEPH MDULI STREET, LEFT INTO ANTON LEMBEDE, STRAIGHT INTO KHUZIMPI SHEZI ROAD (WILLIAMS ROAD)INTO SYDNEY ROAD, RIGHT INTO RICK TURNER AVENUE, TURN RIGHT INTO PRINCESS ALICE AVENUE TO JUBILEE HALL BUS STOP, HOWARD CAMPUS.

RETURN FROM HOWARD CAMPUS JUBILEE HALL BUS STOP VIA PRINCESS ALICE LEFT INTO RICK TURNER, LEFT INTO UMBILO, INTO BEREA ROAD INTO WARWICK AVENUE RIGHT INTO ALICE STREET RIGHT INTO YUSUF DADOO RIGHT INTO ANTON LEMBEDE INTO DIAKONA STREET TO TERMINATE AT 82 DIAKONA STREET

AT 82 DIAKONA STREET.

COLONIAL; 330 DOCTOR PIXLEY KASEME (WEST) STREET – ALONG PIXLEY KASEME, RIGHT INTO MAHATMA GANDHI ROAD, RIGHT INTO ANTON LEMBEDE, STRAIGHT INTO KHUZIMPI SHEZI ROAD, RIGHT INTO RICK TURNER AVENUE, TURN RIGHT INTO PRINCESS ALICE AVENUE TO JUBILEE HALL BUS STOP, HOWARD CAMPUS.

RETURN FROM HOWARD CAMPUS JUBILEE HALL BUS STOP VIA PRINCESS ALICE AVENUE, LEFT INTO RICK TURNER, LEFT INTO UMBILO, RIGHT INTO BEREA INTO DOCTOR PIXLEY KASEME (WEST) STREET TO TERMINATE AT330 DOCTOR PIXLEY KASEME STREET.

ESCOMBE / BEREA; 34 UMBILO ROAD – FROM TERMINUS 34 UMBILO ROAD, LEFT INTO BEREA STREET, LEFT INTO BULWER ROAD, RIGHT INTO RICK TURNER TURN RIGHT INTO PRINCESS ALICE AVENUE TO JUBILEE HALL BUS STOP, HOWARD CAMPUS.

RETURN FROM HOWARD CAMPUS JUBILEE HALL BUS STOP VIA PRINCESS ALICE AVENUE, LEFT INTO RICK TURNER, LEFT INTO UMBILO, TO

RETURN FROM HOWARD CAMPUS JUBILEE HALL BUS STOP VIA PRINCESS ALICE AVENUE, LEFT INTO RICK TURNER, LEFT INTO UMBILO, TO TERMINATE AT34 UMBILO ROAD.

CAMDEN; CORNER OF HUNT AND CHE GUEVARA STREET, BUS STOP – ALONG CHE GUEVARA ROAD, RIGHT INTO MAGWAZA MPHALALA, RIGHT INTO RICK TURNER ROAD, RIGHT INTO PRINCESS ALICE AVENUE TO JUBILEE HALL BUS STOP, HOWARD CAMPUS.

RETURN FROM HOWARD CAMPUS JUBILEE HALL BUS STOP VIA PRINCESS ALICE AVENUE, LEFT INTO RICK TURNER, LEFT INTO UMBILO, LEFT INTO CHE GUEVARA STREET TO BUS STOP AT THE CORNER OF HUNT AND CHE GUEVARA STREET.

SEABOARD; 57 ANTON LEMBEDE STREET – ALONG ANTON LEMBEDE STREET, STRAIGHT INTO KHUZIMPI SHEZI ROAD, RIGHT INTO RICK TURNER AVENUE, TURN RIGHT INTO PRINCESS ALICE AVENUE LEFT INTO RICK TURNER, LEFT INTO UMBILO ROAD, RIGHT INTO BEREA ROAD, INTO WEST STREET RIGHT INTO MAHATMA GANDHI ROAD RIGHT TO57 ANTON LEMBEDE STREET.

SAN SABLE: 84 HOSPITAL ROAD — DOWN HOSPITAL ROAD, RIGHT INTO RIGHT INTO RICK TURNER AVENUE FOLD RIGHT INTO RESET, STRAIGHT INTO RICK TURNER AVENUE FOLD RIGHT INTO RICK TURNER STREET, STRAIGHT INTO RICK TURNER SHEZI ROAD, RIGHT INTO RICK TURNER, LEFT INTO ANTON LEMBEDE STREET, STRAIGHT INTO RICK TURNER AVENUE TO JUBILEE THAN RIGHT INTO RICK TURNER AVENUE TO JUBILEE THAN RIGHT INTO RICK TURNER AVENUE TO JUBILEE HALL BUS STOP HOWARD.

KHUZIMPI SHEZI ROAD, RIGHT INTO RICK TURNER AVENUE, TURN RIGHT INTO PRINCESS ALIĆE AVENUE TO JUBILEE HALL BUS STOP, HOWARD

RETURN FROM HOWARD CAMPUS JUBILEE HALL BUS STOP ALONG PRINCESS ALIVE AVENUE LEFT INTI RICK TURNER, LEFT INTO UMBILO, RIGHT

INTO BEREA ROAD INTO WEST STREET RIGHT INTO MAHATMA GANDHI LEFT TOXA HOSPITAL ROAD.

LANDMARK; 393 DOCTOR PIXLEY KASEME STREET – ALONG DOCTOR PIXLEY KASEME STREET, RIGHT INTO MAHATMA GANDHI STREET, INTO ANTON

LEMBEDE STREET, STRAIGHT INTO KHUZIMPI SHEZI ROAD, RIGHT INTO RICK TURNER AVENUE, TURN RIGHT INTO PRINCESS ALICE AVENUE TO JUBILEE HALL BUS STOP, HOWARD CAMPUS .
RETURN FROM HOWARD CAMPUS JUBILEE HALL BUS STOP ALONG PRINCESS ALICE AVENUE, LEFT INTO RICK TURNER, LEFT INTO UMBILO, RIGHT

INTO BEREA ROAD INTO DOCTOR PIXLEY KASEME STREET TO RESIDENCE AT393 DOCTOR PIXLEY KASEME STREET.
RESERVOIR HEIGHTS; BUS STOP AT MOUNT BATTEN DRIVE LAYBY OPPOSITE POLICE STATION AND WINCHESTER ROAD-DOWN MT. BATTEN DRIVE,
TURN RIGHT ON TO THE N2, LEFT ONTO THE N3, LEFT AT SHERWOOD OFF RAMP, FOLLOW KING CETSHWAYO HIGHWAY, TURN RIGHT INTO CATO MANOR GARDENS, LEFT INTO RICK TURNER ROAD, TURN RIGHT INTO PRINCESS ALICE AVENUE TO JUBILEE HALL BUS STOP, HOWARD. RETURN VIA SAME ROUTE.

ASPARAVICTORIA HEIGHTS; AT204 YUSUF DADOO STREET, BUS STOP- DOWN YUSUF DADOO STREET, TURN RIGHT INTO ANTON LEMBEDE, STRAIGHT INTO KHUZIMPI SHEZI ROAD, RIGHT INTO RICK TURNER AVENUE, TURN RIGHT INTO PRINCESS ALICE AVENUE TO JUBILEE HALL BUS STOP HOWARD CAMPUS.

RETURN FROM HOWARD CAMPUS JUBILEE BUS STOP ALONG PRINCESS ALICE AVENUE, LEFT INTO RICK TURNER, LEFT INTO UMBILO, RIGHT INTO BEREA ROAD LEFT INTO WARWICK AVENUE, RIGHT INTO ALICE STREET, RIGHT T0204 YUSUF DADOO STREET BUS STOP.
DISNEY HEIGHTS; 201 SPARKS ROAD – FROM SPARKS ROAD LEFT TO RANDLES ROAD, KEEP RIGHT AT WATERFALL ROAD, TURN LEFT INTO KING CETSHWAYO HIGHWAY, FOLLOW ROAD TO THE RIGHT, TURN LEFT AT RICK TURNER ROAD, TURN RIGHT INTO PRINCESS ALICE AVENUE TO JUBILEE HALL BUS STOP, HOWARD CAMPUS.

RETURN VIA SAME ROUTE.
ESSENWOOD: - 234 ESSENWOOD ROAD – ALONG ESSENWOOD ROAD, TURN LEFT INTO VAUSE ROAD, RIGHT INTO OVERPORT DRIVE, TURN RIGHT INTO PROBLEM MKHIZE BECOMES BULWER, TURN RIGHT INTO RICK TURNER ROAD, TURN RIGHT INTO PRINCESS ALICE AVENUE, TO JUBILEE HALL

BUS STOP, HOWARD CAMPUS. RETURN FROM HOWARD CAMPUS ALONG PRINCESS ALICE AVENUE, TURN LEFT INTO RICK TURNER, LEFT INTO UMBILO, LEFT INTO BEREA ROAD

REIDRI FROM HOWARD CAMPUS ALONG PRINCESS ALICE AVENUE, TORK LEFT INTO RICK TURNER, LEFT INTO UMBILO, LEFT INTO BEREA ROAD RIGHT TO 234 ESSENWOOD ROAD (RESIDENCE).

DERBY STREET: 13 DERBY STREET – LEFT INTO DR. YUSUF DADOO STREET INTO ANTON LEMBEDE STREET, STRAIGHT INTO KHUZIMPI SHEZI ROAD, RIGHT INTO RICK TURNER AVENUE, TURN RIGHT INTO PRINCESS ALICE AVENUE TO JUBILEE HALL BUS STOP, HOWARD CAMPUS.

RETURN FROM HOWARD CAMPUS ALONG PRINCESS ALICE AVENUE, TURN LEFT INTO RICK TURNER, LEFT INTO UMBILO ROAD, RIGHT INTO BEREA INTO WARWICK, TURN RIGHT INTO ALICE STREET, LEFT INTO ALBERT STREET, RIGHT T03 DERBY STREET.

NEW COMPLEX: 44 BOWEN AVENUE – FROM BUS STOP ON BOWAN AVENUE, TURN RIGHT INTO GROSVENOR ROAD, TURN RIGHT INTO RICK TURNER

ROAD, TURN LEFT INTO PRINCESS ALICE AVENUE TO JUBILEE HALL BUS STOP, HOWARD CAMPUS.
RETURN VIA SAME ROUTE.
WAKESLEIGH; 157 WAKESLEIGH ROAD – PICK-UP AT LAYBY NEXT TO THE RESIDENCE - ALONG WAKESLEIGH ROAD INTO VUSI MZIMELA ROAD, TURN

RIGHT INTO RICK TURNER, TAKE FOURTH LEFT INTO PRINCESS ALIVE AVENUE, TO JUBILEE HALL BUS STOP, HOWARD CAMPUS RETURN VIA SAME ROUTE.

INTERCAMPUS (WESTVILLE TO HOWARD) - FROM WESTVILLE CAMPUS FOLLOW UNIVERSITY ROAD, TURN RIGHT ONTO KING CETSHWAYO HIGHWAY, TURN RIGHT INTO VUSI MZIMELA ROAD, TURN LEFT INTO MARY THIPE STREET, TURN RIGHT INTO SPORT ROAD, TURN LEFT INTO DALE ROAD, TURN RIGHT INTO QUEEN ELIZABETH AVENUE, TURN RIGHT INTO GATE NO2 INTO HOWARD CAMPUS. RETURN VIA SAME ROUTE.

NB: FOOT NOTE TO ALL ROUTES SPECIFIED IN THIS ANNEXURE:

BETWEEN 18H00 AND 07H00 ALL ROUTES AS SPECIFIED IN THIS ANNEXURE, SHALL OPERATE ALONG THE PRESCRIBED ROUTES, TO AND FROM HOWARD COLLEGE ALONG RICK TURNER ROAD ONLY.

BETWEEN 07H00 AND 18H00 ALL RESIDENCE ROUTES AS SPECIFIED IN THIS ANNEXURE, SHALL TERMINATE AND DEPART FROM THE JUBILEE HALL

BUS STOP ONLY.
CHARTER SERVICE IN TERMS OF SECTION 1 (VI) OF ACT 22, OF 2000:
FROM PLACE OF BUSINESS AT 254 RICHMOND ROAD, MARIANHILL, PINETOWN FROM WHERE THE VEHICLE WILL BE DISPATCHED TO A PREARRANGED PICK-UP POINT WITHIN THE PROVINCE OF KWAZULU-NATAL AND FROM SUCH A POINT TO POINTS WITHIN THE REPUBLIC OF SOUTH
AFRICA AND RETURN TO THE PRE-ARRANGED PICK-UP POINTS.
RENDER A "CHARTER SERVICE" AS CONTEMPLATED BY CHAPTER 1 OF ACT NO. 5, OF 2009: NATIONAL LAND TRANSPORT ACT, 2009: MEANS A PUBLIC
TRANSPORT SERVICE OPERATED BY ROAD INVOLVING THE HIRE OF A VEHICLE AND A DRIVER FOR A JOURNEY AT A CHARGE ARRANGED
BEFOREHAND WITH THE OPERATOR, WHERE-



LGKZNG17-2019-JUL

REGION: ALL

4	`	Application Number: ADD011212	$\overline{}$
7)	Application Number: APP011313	_

Applicant: MARINPINE TRANSPORT (PTY) LTD **ID NO.** 1970/014849/07 3) Association: NOT AVAILABLE

Existing Licence Holder: NOT APPLICABLE **ID NO.** NOT APPLICABLE 5)

Type of application: NEW OPERATING LICENCE 7)

Vehicle Type: BUS 9)

Region: DURBAN WEST 11)

Gazette Number: LGKZNG17-2019-JUL 2)

Applicant Address: PO BOX 386 PINETOWN 4) 3600

Existing Licence Holder Address: NOT APPLICABLE 6)

Operating Licence Number: NOTAVAILABLE 8)

1 X 64 (SEATED) + 8 (STANDING) 10)



LGKZNG17-2019-JUL

REGION: ALL

12.1 KZPRERC2782673 - VARIOUS BUS ROUTES - MARINPINE TRANSPORT - UNIVERSITY ROUTES

MARINPINE TRANSPORT (PTY) LTD TRADING AS OLYMPIC BUS LINES

ACUTT; 251 ANTON LEMBEDE STREET – (BUSES TO TERMINATE IN ANTON LEMBEDE ONLY) ALONG ANTON LEMBEDE INTO KHUZIMPI SHEZI ROAD (WILLIAMS ROAD) INTO SYDNEY ROAD, RIGHT INTO RICK TURNER AVENUE, TURN RIGHT INTO PRINCESS ALICE AVENUE TO JUBILEE HALL BUS STOP HOWARD CAMPUS

HOWARD CAMPUS.

RETURN FROM HOWARD CAMPUS JUBILEE HALL VIA PRINCESS ALICE AVENUE INTO RICK TURNER, LEFT INTO UMBILO ROAD, RIGHT INTO BEREA ROAD INTO WEST STREET RIGHT INTO MAHATMA GANDHI ROAD RIGHT INTO ANTON LEMBEDE TO TERMINATE A'251 ANTON LEMBEDE.

ANCHOR / PARKLEIGH; 82 DIAKONIA STREET – TURN ONTO JOSEPH MDULI STREET, LEFT INTO ANTON LEMBEDE, STRAIGHT INTO KHUZIMPI SHEZI ROAD (WILLIAMS ROAD)INTO SYDNEY ROAD, RIGHT INTO RICK TURNER AVENUE, TURN RIGHT INTO PRINCESS ALICE AVENUE TO JUBILEE HALL BUS STOP, HOWARD CAMPUS.

RETURN FROM HOWARD CAMPUS JUBILEE HALL BUS STOP VIA PRINCESS ALICE LEFT INTO RICK TURNER, LEFT INTO UMBILO, INTO BEREA ROAD INTO WARWICK AVENUE RIGHT INTO ALICE STREET RIGHT INTO YUSUF DADOO RIGHT INTO ANTON LEMBEDE INTO DIAKONA STREET TO TERMINATE AT 82 DIAKONA STREET

AT 82 DIAKONA STREET.

COLONIAL; 330 DOCTOR PIXLEY KASEME (WEST) STREET – ALONG PIXLEY KASEME, RIGHT INTO MAHATMA GANDHI ROAD, RIGHT INTO ANTON LEMBEDE, STRAIGHT INTO KHUZIMPI SHEZI ROAD, RIGHT INTO RICK TURNER AVENUE, TURN RIGHT INTO PRINCESS ALICE AVENUE TO JUBILEE HALL BUS STOP, HOWARD CAMPUS.

RETURN FROM HOWARD CAMPUS JUBILEE HALL BUS STOP VIA PRINCESS ALICE AVENUE, LEFT INTO RICK TURNER, LEFT INTO UMBILO, RIGHT INTO BEREA INTO DOCTOR PIXLEY KASEME (WEST) STREET TO TERMINATE AT330 DOCTOR PIXLEY KASEME STREET.

ESCOMBE / BEREA; 34 UMBILO ROAD – FROM TERMINUS 34 UMBILO ROAD, LEFT INTO BEREA STREET, LEFT INTO BULWER ROAD, RIGHT INTO RICK TURNER TURN RIGHT INTO PRINCESS ALICE AVENUE TO JUBILEE HALL BUS STOP, HOWARD CAMPUS.

RETURN FROM HOWARD CAMPUS JUBILEE HALL BUS STOP VIA PRINCESS ALICE AVENUE, LEFT INTO RICK TURNER, LEFT INTO UMBILO, TO

RETURN FROM HOWARD CAMPUS JUBILEE HALL BUS STOP VIA PRINCESS ALICE AVENUE, LEFT INTO RICK TURNER, LEFT INTO UMBILO, TO TERMINATE AT34 UMBILO ROAD.

CAMDEN; CORNER OF HUNT AND CHE GUEVARA STREET, BUS STOP – ALONG CHE GUEVARA ROAD, RIGHT INTO MAGWAZA MPHALALA, RIGHT INTO RICK TURNER ROAD, RIGHT INTO PRINCESS ALICE AVENUE TO JUBILEE HALL BUS STOP, HOWARD CAMPUS.

RETURN FROM HOWARD CAMPUS JUBILEE HALL BUS STOP VIA PRINCESS ALICE AVENUE, LEFT INTO RICK TURNER, LEFT INTO UMBILO, LEFT INTO CHE GUEVARA STREET TO BUS STOP AT THE CORNER OF HUNT AND CHE GUEVARA STREET.

SEABOARD; 57 ANTON LEMBEDE STREET – ALONG ANTON LEMBEDE STREET, STRAIGHT INTO KHUZIMPI SHEZI ROAD, RIGHT INTO RICK TURNER AVENUE, TURN RIGHT INTO PRINCESS ALICE AVENUE LEFT INTO RICK TURNER, LEFT INTO UMBILO ROAD, RIGHT INTO BEREA ROAD, INTO WEST STREET RIGHT INTO MAHATMA GANDHI ROAD RIGHT TO57 ANTON LEMBEDE STREET.

SAN SABLE: 84 HOSPITAL ROAD — DOWN HOSPITAL ROAD, RIGHT INTO RIGHT INTO RICK TURNER AVENUE FOLD RIGHT INTO RESET, STRAIGHT INTO RICK TURNER AVENUE FOLD RIGHT INTO RICK TURNER STREET, STRAIGHT INTO RICK TURNER SHEZI ROAD, RIGHT INTO RICK TURNER, LEFT INTO ANTON LEMBEDE STREET, STRAIGHT INTO RICK TURNER AVENUE TO JUBILEE THAN RIGHT INTO RICK TURNER AVENUE TO JUBILEE THAN RIGHT INTO RICK TURNER AVENUE TO JUBILEE HALL BUS STOP HOWARD. KHUZIMPI SHEZI ROAD, RIGHT INTO RICK TURNER AVENUE, TURN RIGHT INTO PRINCESS ALIĆE AVENUE TO JUBILEE HALL BUS STOP, HOWARD

RETURN FROM HOWARD CAMPUS JUBILEE HALL BUS STOP ALONG PRINCESS ALIVE AVENUE LEFT INTI RICK TURNER, LEFT INTO UMBILO, RIGHT

INTO BEREA ROAD INTO WEST STREET RIGHT INTO MAHATMA GANDHI LEFT TOXA HOSPITAL ROAD.

LANDMARK; 393 DOCTOR PIXLEY KASEME STREET – ALONG DOCTOR PIXLEY KASEME STREET, RIGHT INTO MAHATMA GANDHI STREET, INTO ANTON

LEMBEDE STREET, STRAIGHT INTO KHUZIMPI SHEZI ROAD, RIGHT INTO RICK TURNER AVENUE, TURN RIGHT INTO PRINCESS ALICE AVENUE TO

JUBILEE HALL BUS STOP, HOWARD CAMPUS .
RETURN FROM HOWARD CAMPUS JUBILEE HALL BUS STOP ALONG PRINCESS ALICE AVENUE, LEFT INTO RICK TURNER, LEFT INTO UMBILO, RIGHT

INTO BEREA ROAD INTO DOCTOR PIXLEY KASEME STREET TO RESIDENCE AT393 DOCTOR PIXLEY KASEME STREET.
RESERVOIR HEIGHTS; BUS STOP AT MOUNT BATTEN DRIVE LAYBY OPPOSITE POLICE STATION AND WINCHESTER ROAD-DOWN MT. BATTEN DRIVE,
TURN RIGHT ON TO THE N2, LEFT ONTO THE N3, LEFT AT SHERWOOD OFF RAMP, FOLLOW KING CETSHWAYO HIGHWAY, TURN RIGHT INTO CATO

MANOR GARDENS, LEFT INTO RICK TURNER ROAD, TURN RIGHT INTO PRINCESS ALICE AVENUE TO JUBILEE HALL BUS STOP, HOWARD. RETURN VIA SAME ROUTE.

ASPARAVICTORIA HEIGHTS; AT204 YUSUF DADOO STREET, BUS STOP- DOWN YUSUF DADOO STREET, TURN RIGHT INTO ANTON LEMBEDE, STRAIGHT INTO KHUZIMPI SHEZI ROAD, RIGHT INTO RICK TURNER AVENUE, TURN RIGHT INTO PRINCESS ALICE AVENUE TO JUBILEE HALL BUS STOP HOWARD CAMPUS.

RETURN FROM HOWARD CAMPUS JUBILEE BUS STOP ALONG PRINCESS ALICE AVENUE, LEFT INTO RICK TURNER, LEFT INTO UMBILO, RIGHT INTO BEREA ROAD LEFT INTO WARWICK AVENUE, RIGHT INTO ALICE STREET, RIGHT T0204 YUSUF DADOO STREET BUS STOP.
DISNEY HEIGHTS; 201 SPARKS ROAD – FROM SPARKS ROAD LEFT TO RANDLES ROAD, KEEP RIGHT AT WATERFALL ROAD, TURN LEFT INTO KING CETSHWAYO HIGHWAY, FOLLOW ROAD TO THE RIGHT, TURN LEFT AT RICK TURNER ROAD, TURN RIGHT INTO PRINCESS ALICE AVENUE TO JUBILEE HALL BUS STOP, HOWARD CAMPUS.

RETURN VIA SAME ROUTE.
ESSENWOOD: - 234 ESSENWOOD ROAD – ALONG ESSENWOOD ROAD, TURN LEFT INTO VAUSE ROAD, RIGHT INTO OVERPORT DRIVE, TURN RIGHT INTO PROBLEM MKHIZE BECOMES BULWER, TURN RIGHT INTO RICK TURNER ROAD, TURN RIGHT INTO PRINCESS ALICE AVENUE, TO JUBILEE HALL

BUS STOP, HOWARD CAMPUS. RETURN FROM HOWARD CAMPUS ALONG PRINCESS ALICE AVENUE, TURN LEFT INTO RICK TURNER, LEFT INTO UMBILO, LEFT INTO BEREA ROAD

REIDRI FROM HOWARD CAMPUS ALONG PRINCESS ALICE AVENUE, TORK LEFT INTO RICK TURNER, LEFT INTO UMBILO, LEFT INTO BEREA ROAD RIGHT TO 234 ESSENWOOD ROAD (RESIDENCE).

DERBY STREET: 13 DERBY STREET – LEFT INTO DR. YUSUF DADOO STREET INTO ANTON LEMBEDE STREET, STRAIGHT INTO KHUZIMPI SHEZI ROAD, RIGHT INTO RICK TURNER AVENUE, TURN RIGHT INTO PRINCESS ALICE AVENUE TO JUBILEE HALL BUS STOP, HOWARD CAMPUS.

RETURN FROM HOWARD CAMPUS ALONG PRINCESS ALICE AVENUE, TURN LEFT INTO RICK TURNER, LEFT INTO UMBILO ROAD, RIGHT INTO BEREA INTO WARWICK, TURN RIGHT INTO ALICE STREET, LEFT INTO ALBERT STREET, RIGHT T03 DERBY STREET.

NEW COMPLEX: 44 BOWEN AVENUE – FROM BUS STOP ON BOWAN AVENUE, TURN RIGHT INTO GROSVENOR ROAD, TURN RIGHT INTO RICK TURNER

ROAD, TURN LEFT INTO PRINCESS ALICE AVENUE TO JUBILEE HALL BUS STOP, HOWARD CAMPUS.
RETURN VIA SAME ROUTE.
WAKESLEIGH; 157 WAKESLEIGH ROAD – PICK-UP AT LAYBY NEXT TO THE RESIDENCE - ALONG WAKESLEIGH ROAD INTO VUSI MZIMELA ROAD, TURN

RIGHT INTO RICK TURNER, TAKE FOURTH LEFT INTO PRINCESS ALIVE AVENUE, TO JUBILEE HALL BUS STOP, HOWARD CAMPUS RETURN VIA SAME ROUTE.

INTERCAMPUS (WESTVILLE TO HOWARD) - FROM WESTVILLE CAMPUS FOLLOW UNIVERSITY ROAD, TURN RIGHT ONTO KING CETSHWAYO HIGHWAY, TURN RIGHT INTO VUSI MZIMELA ROAD, TURN LEFT INTO MARY THIPE STREET, TURN RIGHT INTO SPORT ROAD, TURN LEFT INTO DALE ROAD, TURN RIGHT INTO QUEEN ELIZABETH AVENUE, TURN RIGHT INTO GATE NO2 INTO HOWARD CAMPUS. RETURN VIA SAME ROUTE.

NB: FOOT NOTE TO ALL ROUTES SPECIFIED IN THIS ANNEXURE:

BETWEEN 18H00 AND 07H00 ALL ROUTES AS SPECIFIED IN THIS ANNEXURE, SHALL OPERATE ALONG THE PRESCRIBED ROUTES, TO AND FROM HOWARD COLLEGE ALONG RICK TURNER ROAD ONLY.

BETWEEN 07H00 AND 18H00 ALL RESIDENCE ROUTES AS SPECIFIED IN THIS ANNEXURE, SHALL TERMINATE AND DEPART FROM THE JUBILEE HALL

BUS STOP ONLY.
CHARTER SERVICE IN TERMS OF SECTION 1 (VI) OF ACT 22, OF 2000:
FROM PLACE OF BUSINESS AT 254 RICHMOND ROAD, MARIANHILL, PINETOWN FROM WHERE THE VEHICLE WILL BE DISPATCHED TO A PREARRANGED PICK-UP POINT WITHIN THE PROVINCE OF KWAZULU-NATAL AND FROM SUCH A POINT TO POINTS WITHIN THE REPUBLIC OF SOUTH
AFRICA AND RETURN TO THE PRE-ARRANGED PICK-UP POINTS.
RENDER A "CHARTER SERVICE" AS CONTEMPLATED BY CHAPTER 1 OF ACT NO. 5, OF 2009: NATIONAL LAND TRANSPORT ACT, 2009: MEANS A PUBLIC
TRANSPORT SERVICE OPERATED BY ROAD INVOLVING THE HIRE OF A VEHICLE AND A DRIVER FOR A JOURNEY AT A CHARGE ARRANGED
BEFOREHAND WITH THE OPERATOR, WHERE-



REVERSE ROUTE

GAZETTE

LGKZNG17-2019-JUL

REGION: ALL

Application Number: APP0113286 Gazette Number: LGKZNG17-2019-JUL 1) 2) Applicant: GS MTSHALI 3) 4) Applicant Address: ID NO. 7904041213089 O BOX 3365 Association: MANDINI-SUNDUMBILI AND TUGELA TAXI O.A MANDENI KWA-ZULU NATAL 4491 Existing Licence Holder: AB MTSHALI **Existing Licence Holder Address:** 5) 6) ID NO. 6803035477083 PO BOX 4493 SUNDUMBILI KWA ZULU NATAL KWA-ZULU NATAL 4491 Type of application: DECEASED TRANSFER AND NEW OPERATING 7) Operating Licence Number: LKNKZN0127309 LICENCE Vehicle Type: MINIBUS TAXI 1 X 9-16 (SEATED) + 0 (STANDING) 9) 10) Region: ILEMBE 11) 2206WA2100DX10047487 - MANDINI TAXI RANK TO MELMOTH TAXI RANK FROM MANDINI TAXI RANK USE THE OUTWARD ROUTES AS STATED IN ROUTE2 ABOVE THEN ALONG R66/ R34 MELMOTH BECOMING PIET RETIEF 12.1 STREET TURN RIGHT INTO VICTORIA STREET AND THEN TURN LEFT INTO MELMOTH TAXI RANK. FROM MELMOTH TAXI RANK TURN RIGHT INTO VICTORIA STREET AND LEFT INTO PIET RETIEF STREET BECOMING R66 PROCEED ALONG BACKWARDS TO THE STARTING POINT USING THE SAME FORWARD ROUTE 2206WA22076I10047489 - MANDINI TAXI RANK TO ULUNDI TAXI RANK 12.2 FROM MANDINI TAXI RANK USE THE OUTWARD ROUTES AS STATED IN ROUTE2 ABOVE THEN ALONG R66/ R34 BECOMING R66 WHICH CHANGES INTO KING DINIZULU HIGHWAY IN ULUNDI TURN RIGHT INTO PRINCESS MAGOGO STREET THEN LEFT INTO ULUNDI TAXI RANK. REVERSE ROUTE FROM ULUNDI TAXI RANK TURN RIGHT INTO PRINCESS MAGOGO STREET THEN LEFT INTO KING DINIZULU HIGHWAY BECOMING R66 THEN DRIVE BACKWARDS ALONG THE SAME FORWARD ROUTE. 12.3 2206WA22071T10047514 - MANDINI TO ESHOWE FROM MANDINI TAXI RANK TURN LEFT INTO ROAD NO.P459 BECOMING WHITE STREET AT ISITHEBE WHICH ALSO CHANGES INTO ROAD NO.P265, PROCEED ALONG AND TURN LEFT AND JOIN R102.TURN LEFT AND PROCEED ALONG R66, TURN LEFT INTO ROAD NO.P323 BECOMING JOHN ROSS HIGHWAY THEN RIGHT INTO OSBORNE ROAD AND INTO A ROAD WHICH LEADS TO ESHOWE TAXI RANK. ALTERNATIVE ROUTE: FROM MANDINI TAXI RANK TURN RIGHT INTO ROAD NO.459 TURN LEFT INTO ROAD NO. 258 PROCEED STRAIGHT AND TURN LEFT INTO R102 THEN DRIVE ALONG AS STATED ABOVE TO THE FINAL DESTINATION. ALTERNATIVELY: DRIVE ALONG ROAD NO.258 AND TURN LEFT INTO N2 FREE WAY THEN LEFT INTO R66 ESHOWE DIRECTION AND PROCEED ALONG R66 THEN LEFT TURN INTO KANGELA ROAD AND LEFT TURN IN TO MANGOSUTHU BUTHELEZI DRIVE AND LEFT INTO OSBORNE ROAD THEN RIGHT INTO A ROAD WHICH LEADS TO ESHOWE REVERSE ROLLTE REVISE ROUTE.
FROM ESHOWE TAXI RANK TURN LEFT INTO MAIN ROAD THEN RIGHT INTO JOHN ROSS HIGHWAY BECOMING ROAD NO.1823 AND THEN DRIVE
BACKWARDS USING THE SAME FORWARD ROUTE OR FROM JOHN ROSS HIGHWAY PROCEED INTO OSBORNE ROAD, THEN RIGHT INTO MANGOSUTHU BUTHELEZI DRIVE AND RIGHT INTO KANGELA ROAD THEN RIGHT INTO R66 AND DRIVE BACKWARDS USING THE SAME FORWARD 2206WA2209QT00047515 - UNIVERSITY PARK TO REKENS/ISITHEBE, SUNDUMBILI TO ISITHEBE INDUSTRIAL AREA FROM MANDINI TAXI RANK DRIVE ALONG AS DETAILED IN ROUTE2 ABOVE THEN AT ISITHEBE TURN LEFT INTO BLUE STREET THEN GO ALONG GREEN STREET THEN DRIVE ALONG ALL THE MAIN STREETS SUCH AS YELLOW STREET , BROWN STREET, ORANGE STREET AND RED STREET. 12.4 FROM AGREED UPON PICK-UP POINTS IN ISITHEBE INDUSTRIAL AREA DRIVE ALONG ALL MAIN STREETS BACK TO THE STARTING POINT USING THE SAME FORWARD ROUTE. 2206WA2206W900047516 - MANDINI TAXI RANK TO MTUBATUBA TAXI RANK 12.5 FROM MANDINI TAXI RANK USE THE OUTWARD ROUTES MENTIONED IN ROUTE 2 ABOVE THEN ALONG ROAD NO. 258 TURN LEFT AND PROCEED ALONG N2 FREE WAY. DRIVE ALONG № AND AFTER PASSING KWAMSANE TOWNSHIP TURN RIGHT INTO ROAD NO. ₱237/ R618 PROCEED ALONG THEN TURN LEFT INTO RIVERVIEW ROAD AND THEN RIGHT INTO INYATHI ROAD RIGHT AGAIN INTO INKOSI MTUBATUBA ROAD THEN PROCEED STRAIGHT RETURN ROUTE REPORT MTUBATUBA TAXI RANK DRIVE ALONG INKOSI MTUBATUBA ROAD THE TURN LEFT INTO INYATHI ROAD AND THEN DRIVE BACKWARDS USING THE SAME FORWARD ROUTE. 12.6 2206WA2206W900047517 - MANDINI TAXI RANK TO NONGOMA FROM MANDINI TAXI RANK USE THE OUTWARDS ROUTES AS STATED IN ROUTE2 ABOVE THEN ALONG R66 BECOMING KING DINIZULU HIGHWAY IN ULUNDI WHICH CHANGES BACK TO R66 AFTER PASSING ULUNDI, THEN IN NONGOMA STILL ALONG THE SAME ROUTE TURN LEFT INTO NONGOMA TAXI RANK.

FROM NONGOMA TAXI RANK TURN RIGHT INTO R66 THEN PROCEED STRAIGHT TO THE STARTING POINT USING THE SAME FORWARD ROUTE.



LGKZNG17-2019-JUL

REGION: ALL

12.7 2206WA2202H110047518 - MANDINI TO EMPANGENI

FROM MANDINI TAXI RANK EITHER DRIVE ALONG ROAD NO.P459 THEN JOIN ROAD NO.258 TOWARDS R102 NORTHWARDS OR DRIVE ALONG ROAD NO.P459 BECOMING WHITE STREET AT ISITHEBE AND PROCEED AUCNG AS DETAILED ABOVE IN ROUTEZ TOWARDS R102,AT EMPANGENI R102 BECOMES GRANTHAM HIGHWAY THEN TURN RIGHT TOWARDS FOURTH AVENUE CIRCLE THEN LEFT AND DRIVE ALONG TANNER ROAD THEN RIGHT INTO A DRIVE-WAY WHICH LEADS TO EMPANGENI TAXI RANK A AND FINALLY LEFT INTO A LONG DISTANCE TAXI RANK.

FROM EMPANGENI TAXI RANK JOIN TANNER ROAD THEN TURN LEFT AND DRIVE INTO FOURTH AVENUE CIRCLE AND PROCEED ALONG R02, USE THE SAME FORWARD ROUTE TO DRIVE BACK TO THE STARTING POINT.

2206WA2207X,I10047520 - MANDINI TAXI RANK TO EMPANGENI TAXI RANK 12.8 FROM MANDINI TAXI RANK TO EMPANGENI TAXI RANK, TURN RIGHT FROM MANDINI ROBOT, TURN LEFT INTO R02 (N2), TURN RIGHT USING TANNER ROAD TO EMPANGENI TAXI RANK DROP OFF AND PICK UP AT THE RANK, BACK TO MANDINI USING THE SAME ROUTE

12.9 2206WA1205GJ10047523 - MANDINI TO STANGER

> FROM MANDINI TAXI RANK MAKE USE OF OUTWARD ROUTES AS DETAILED IN ROUTE1 ABOVE THEN AT AN INTERSECTION OF R102 AND BLYTHEDALE BEACH IN STANGER TURN RIGHT INTO LINK STREET AND RIGHT AGAIN JOINING BALCOMB STREET THEN LEFT INTO STANGER TAXI RANK. RETURN USING THE SAME ROUTE

2206WA22074410047527 - MANDINI TAXI RANK TO MKUZE TAXI RANK FROM MANDINI TAXI RANK MAKE USE OF OUTWARDS ROUTES AS DETAILED IN ROUTES8 & 9 ABOVE, THEN ALONG R102 PROCEED ALONG AS STATED 12.10 IN ROUTE 14 ABOVE AND ARRIVE AT MKUZE TAXI RANK

2206WA2206LS10047529 - MANDINI TAXI RANK TO DURBAN TAXI RANK 12.11

EROM MANDINI TAXI RANK PROCEED ALONG AN OUTWARD ROAD FROM THE RANK THEN TURN RIGHT INTO ROAD NO.₱459, DRIVE ALONG THEN TURN LEFT INTO ROAD NO.258 THEN PROCEED ONTO AN ON RAMP TO ₱102, TURN LEFT SOUTHWARDS ALONG ₱102.AT STANGER TURN LEFT INTO BLYTHEDALE BEACH DRIVE ALONG ₱74 AND THEN JOIN INTO № FREEWAY. PROCEED ALONG № FREEWAY AND TURN LEFT AT UMHLANGA INTO № 1 LEFT INTO M4, THEN PROCEED TOWARDS THE CITY CENTRE ALONG M4 AND TURN RIGHT INTO M17W ARGYLE ROAD THEN LEFT INTO R102 UMGENI ROAD. PROCEED ALONG AND TURN RIGHT INTO LEOPOLD STREET THEN LEFT MARKET ROAD AND THEN JOIN WILLIAMS ROAD. TURN RIGHT INTO SMITH STREET THEN RIGHT INTO WARMICK AVENUE. RIGHT INTO ALICE STREET AND THEN LEFT INTO ALBERT STREET AND PARK ON THE RIGHT INTO THE TEACHER'S CENTRE TAXI RANK.

ALTERNATIVE ROUTE
FROM MANDINI TAXI RANK PROCEED AS STATED ABOVE IN ROUTE1.ALONG ROAD NO.258 TURN RIGHT INTO N2 FREEWAY DRIVE ALONG AND AT E.B.
CLOETE JUNCTION TURN LEFT INTO N3 TOWARDS EAST THEN JOIN OLD DUTCH ROAD BECOMING ALICE STREET THEN RIGHT INTO MARKET ROAD
PROCEED ALONG AND DROP OFF PASSENGERS AT BEREA STATION THEN PROCEED ALONG WILLIAMS ROAD AND TURN RIGHT INTO SMIT STREET
AND PROCEED AS STATED ABOVE TO THE FINAL DESTINATION.

FROM TEACHER'S CENTRE TAXI RANK EITHER RIGHT INTO UMGENI ROAD TURN RIGHT INTO LEOPOLD STREET AND JOIN CANONGATE ROAD THEN PROCEED STRAIGHT INTO N3 FREEWAY AND DRIVE BACKWARDS USING THE SAME FORWARD ROUTE AS STATED ABOVE OR DRIVE ALONG UMGENI ROAD THEN PROCEED AS STATED IN THE FORWARD ROUTE ABOVE.



LGKZNG17-2019-JUL

1)	Application Number: APP0113402	2)	Gazette Number: LGKZNG17-2019-JUL
3)	Applicant: BB NSIMBI ID NO. 5912240843087 Association: BULWER & DONNYBROOK TAXI ASSOCIATION	4)	Applicant Address: P O BOX 151 DONNYBROOK BULWER 3237
5)	Existing Licence Holder: TM NSIMBI ID NO. 5510185272088	6)	Existing Licence Holder Address: P O BOX 115 DONNYBROOK KWAZULU-NATAL KWA-ZULU NATAL 3237
7)	Type of application: DECEASED TRANSFER AND NEW OPERATING LICENCE	8)	Operating Licence Number: LKNKZN0120518
9)	Vehicle Type: MINIBUS	10)	1 X 15 (SEATED) + 0 (STANDING)
11)	Region: SISONKE		
12.1	22068T2100H300051144 - BULWER TO PIETERMARITZBURG.		
	INBOUND: FROM BULWER. ROUTE: MR7, MOSES MABHIDA (EDENDALE) ROAD, LANGALIBALELE (LONG) STREET TO BAVERSTOCK TAXI TERMINAL-OFF PINE/HAVELOCK (KP@037).	MARKET) STREET, RETIEF STREET, PIETERMARITZ STREET, HAVELOCK
	OUTBOUND: FROM BAVERSTOCK TAXI TERMINAL-OFF PINE/HAVELOCK (KPI ROUTE -PASSING: HAVELOCK STREET,PINE STREET,MOSES MABHIDA(EDEI		ROAD, MR TO BULWER.
12.2	2206SC2100H310051146 - CENTECOW TO PIETEMARITZBURG.		
	INBOUND: FROM CENTECOW MISSION. ROUTE - PASSING: (D1349, D1345, P427, P422), MR7 MOSES MABHIDA (EDEN STREET,PIETERMARITZ STREET,HAVELOCK STREET TO (DESTINATION): BA	DALE)RO	DAD,LANGALIBALELE (LONGMARKET) STREET, RETIEF DCK TAXI TERMINAL- OFF PINE/HAVELOCK (KP 0 037).
	OUTBOUND: FROM BAVERSTOCK TAXI TERMINAL-OFF PINE/HAVELOCK (KP(ROUTE - PASSING: HAVELOCK STREET, PINE STREET, MOSES MABHIDA (ED) ROAD, MR, (P422, P427, D1345, D1349) TO CENTECOW MISSION.
12.3	2206L021004R00051147 - BULWER TO DURBAN		
	INBOUND FROM: BULWER, ROUTE - PASSING: D782,MR23, MR7, MOSES MAB MANZI (MURRAY) ROAD, CB DOWNES, MARKET, N3, M13, OLD MAIN ROAD, C		
	OUTBOUND:		
	FROM: DURBAN ROUTE - PASSING: N3, MARKET ROAD, CB DOWNES, GLAD (EDENDALE) ROAD, MR7, MR23,D782 TO BULWER.	YS MANZ	ZI (MURRAY)ROAD, ARCHIE GUMEDE (NEWPRT), MOSES MABHIDA
	RESTRICTIONS:		
	IN PINETOWN, ONLY OFF-LOADING OF PASSENGERS IS PERMITTED. THE LO	DADING	OF PASSENGERS IN PINETOWN IS NOT PERMITTED.
12.4	2206L022068T10051148 - BULWER TO HLANGANANI.		
	INBOUND: FROM BULWER ROUTE: MR23, MR7, D1220, MR7, P419,D1208, RETURN P419, D1208,TO HLAN	IGANANI	
	OUTBOUND: FROM HLANGANANI ROUTE - PASSING: P419, MR7 D1220,RETURN D1220, MR7,MR23 TO BULWER		
12.5	2206L022069U10051149 - BULWER TO IXOPO.	••	
	INBOUND FROM: BULWER ROUTE - PASSING: MR7, MR23 TO IXOPO.		
	OUTBOUND FROM: IXOPO ROUTE - PASSING: MR23,MR7 TO BULWER.		
12.6	2206L02202B910051150 - BULWER TO UNDERBERG		
	INBOUND FROM: BULWER ROUTE - PASSING: MR7.P126 TO UNDERBERG.		
	OUTBOUND FROM: UNDERBERG ROUTE - PASSING: P126,MR7 TO BULWER.		
12.7	22068T22068T00051151 - DONNYBROOK TO CREIGHTON.		
	INBOUND: FROM DONNYBROOK ROUTE - PASSING: MR23,MR8,P246 TO CREIGHTON.		
	OUTBOUND: FROM UNDERBERG ROUTE - PASSING: P246, MR8,P89,MR23 TO BULWER.		
12.8	22068T22069U10051152 - CENTECOW MISSION TO IXOPO.		
	INBOUND FROM: CENTECOW MISSION ROUTE - PASSING: D1349, D1345, P42 TO IXOPO.	27,MR8, N	MR23
	OUTBOUND: FROM: IXOPO ROUTE - PASSING: MR23, MR8,P427,D1345,D1349 TO CENTOCOW MISSION.		



LGKZNG17-2019-JUL

1)	Application Number: APP0113403	2)	Gazette Number: LGKZNG17-2019-JUL
3)	Applicant: BB NSIMBI ID NO. 5912240843087 Association: BULWER & DONNYBROOK TAXI ASSOCIATION	4)	Applicant Address: P O BOX 151 DONNYBROOK BULWER 3237
5)	Existing Licence Holder: TM NSIMBI ID NO. 5510185272088	6)	Existing Licence Holder Address: P O BOX 115 DONNYBROOK KWAZULU-NATAL KWA-ZULU NATAL 3237
7)	Type of application: DECEASED TRANSFER AND NEW OPERATING LICENCE	8)	Operating Licence Number: LKNKZN0120520
9)	Vehicle Type: MINIBUS	10)	1 X 15 (SEATED) + 0 (STANDING)
11)	Region: SISONKE		
12.1	22068T2100H300051144 - BULWER TO PIETERMARITZBURG.		
	INBOUND: FROM BULWER. ROUTE: MR7, MOSES MABHIDA (EDENDALE) ROAD, LANGALIBALELE (LONGI STREET TO BAVERSTOCK TAXI TERMINAL-OFF PINE/HAVELOCK (KP©037).	MARKET) STREET, RETIEF STREET, PIETERMARITZ STREET, HAVELOCK
	OUTBOUND: FROM BAVERSTOCK TAXI TERMINAL-OFF PINE/HAVELOCK (KPI ROUTE -PASSING: HAVELOCK STREET,PINE STREET,MOSES MABHIDA(EDEI		ROAD, MR TO BULWER.
12.2	2206SC2100H310051146 - CENTECOW TO PIETEMARITZBURG.		
	INBOUND: FROM CENTECOW MISSION. ROUTE - PASSING: (D1349, D1345, P427, P422), MR7 MOSES MABHIDA (EDENDALE)ROAD,LANGALIBALELE (LONGMARKET) STREET, RETIEF STREET,PIETERMARITZ STREET,HAVELOCK STREET TO (DESTINATION): BAVERSTOCK TAXI TERMINAL- OFF PINE/HAVELOCK (KP0037).		
	OUTBOUND: FROM BAVERSTOCK TAXI TERMINAL-OFF PINE/HAVELOCK (KPROUTE - PASSING: HAVELOCK STREET, PINE STREET, MOSES MABHIDA (ED) ROAD, MR, (P422, P427, D1345, D1349) TO CENTECOW MISSION.
12.3	2206L021004R00051147 - BULWER TO DURBAN		
	INBOUND FROM: BULWER, ROUTE - PASSING: D782,MR23, MR7, MOSES MAE MANZI (MURRAY) ROAD, CB DOWNES, MARKET, N3, M13, OLD MAIN ROAD, C		
	OUTBOUND:		
	FROM: DURBAN ROUTE - PASSING: N3, MARKET ROAD, CB DOWNES, GLAD (EDENDALE) ROAD, MR7, MR23,D782 TO BULWER.	YS MANZ	ZI (MURRAY)ROAD, ARCHIE GUMEDE (NEWPRT), MOSES MABHIDA
	RESTRICTIONS:		
	IN PINETOWN, ONLY OFF-LOADING OF PASSENGERS IS PERMITTED. THE LO	DADING	OF PASSENGERS IN PINETOWN IS NOT PERMITTED.
12.4	2206L022068T10051148 - BULWER TO HLANGANANI.		
	INBOUND: FROM BULWER ROUTE: MR23, MR7, D1220, MR7, P419,D1208, RETURN P419, D1208,TO HLAN	IGANANI	
	OUTBOUND: FROM HLANGANANI ROUTE - PASSING: P419, MR7 D1220,RETURN D1220, MR7,MR23 TO BULWER	,	
12.5	2206L022069U10051149 - BULWER TO IXOPO.		
	INBOUND FROM: BULWER ROUTE - PASSING: MR7, MR23 TO IXOPO.		
	OUTBOUND FROM: IXOPO ROUTE - PASSING: MR23,MR7 TO BULWER.		
12.6	2206L02202B910051150 - BULWER TO UNDERBERG		
	INBOUND FROM: BULWER ROUTE - PASSING: MR7.P126 TO UNDERBERG.		
	OUTBOUND FROM: UNDERBERG ROUTE - PASSING: P126,MR7 TO BULWER.		
12.7	22068T22068T00051151 - DONNYBROOK TO CREIGHTON.		
	INBOUND: FROM DONNYBROOK ROUTE - PASSING: MR23,MR8,P246 TO CREIGHTON.		
	OUTBOUND: FROM UNDERBERG ROUTE - PASSING: P246, MR8,P89,MR23 TO BULWER.		
12.8	22068T22069U10051152 - CENTECOW MISSION TO IXOPO.		
	INBOUND FROM: CENTECOW MISSION ROUTE - PASSING: D1349, D1345, P42 TO IXOPO.	27,MR8, I	MR23
	OUTBOUND: FROM: IXOPO ROUTE - PASSING: MR23, MR8,P427,D1345,D1349 TO CENTOCOW MISSION.		



LGKZNG17-2019-JUL

REGION: ALL

Application Number: APP0113433 1)

Applicant: RD MAPHUMULO 3) ID NO. 5810106554089

Association: MALUKAZI TAXI ASSOCIATION

Existing Licence Holder: MAFIKELA PROTAS MADUNA 5)

ID NO. 6201135840088

Type of application: RENEWAL AND NORMAL TRANSFER 7)

Vehicle Type: MINIBUS 9) Region: NINGIZMU 2

11)

Gazette Number: LGKZNG17-2019-JUL 2)

4) Applicant Address: ISIPHINGO 4110

Existing Licence Holder Address: 6) PO BOX 5335

ISIPINGO

Operating Licence Number: LGKZN1203000163 8)

1 X 13 (SEATED) + 0 (STANDING) 10)

2206QE2209WC00049624 - FROM THE TAXI RANK, CORNER OF LOTUS AND POSTUM ROADS, ALONG POSTUM ROAD, PICKING UP AT THE TAXI STOPS NEAR THE INTERSECTION WITH ROADS 6,5,4,3 AND 2 AND PROCEED ALONG POSTUM ROAD, RIGHT INTO M35 LEFT INTO OLD MAIN ROAD, LEFT INTO ALEXANDRA AVENUE, LEFT INTO RANK C NEAR REDBRO CENTRE, DROP OFF AND PICK UP PASSENGERS AND RETURN TO MALUKAZI TAXI RANK 12.1

12.2 2209WC2209WC00049625 - ISIPINGO TO ISIPINGO

2209WC2209WC00049625 - ISIPINGO TO ISIPINGO
FROM THE TAXI RANK ON ROAD 2456, NEAR EZIMBOKODWENI RIVER, ALONG ROADS 2456, LEFT INTO ROAD 2462, PICKING UP AT DESIGNATED TAXI
STOPS, PROCEED ALONG 2456, PASSING ROADS 2464, 2462, EMAFEYZINI PRIMARY SCHOOL, 2456 AND 2403. TURN RIGHT INTO ROAD 2403 AND
PROCEED TO PICK NEAR ROAD 2430, TURN LEFT INTO ROAD 2455, RIGHT INTO 2472 AND PROCEED PASSING ROADS 2403 INTO 2472 INTO 2474
PASSING 2475 AND CONTINUE ALONG 2474 TO SOUTH SPINAL ROAD. TURN RIGHT INTO SOUTH SPINAL ROAD, LEFT INTO MR80, PICKING UP NEAR
ROAD 2448 AND M35, TURN LEFT INTO M35 AND PICK UP AT TAXI STOP ON M35 AND PROCEED ALONG M35, PICK UP NEAR ROAD 2103 (NEAR SHELL
GARAGE) AND PROCEED PASSING ROAD 108042, PASSING THE POWER STATION, LEFT AT THE FIRST ROBOT INTO OLD MAIN ROAD (ISIPINGO), LEFT
AT SECOND ROBOT INTO ALEXANDRA AVENUE AND PROCEED ALONG M35 AND PROCEED TO RANK C IN ISIPINGO (NEAR REDBRO CENTRE). AND
PETILIPIA JA ONG THE SAME POLITE IN PEVEPSE

RETURN ALONG THE SAME ROUTE IN REVERSE

12.3 2206QE21004R00049626 - PHILANI VALLEY TO DURBAN PROM PHILANI VALLEY TO M35 TURN RIGHT INTO JEFFELS ROAD, CONTINUE TO WILCOX ROAD, TURN RIGHT INTO PROSPECTON ROAD, CONTINUE WITH PROSPECTON ROAD AND TURN RIGHT INTO M2, AND PROCEED LEFT INTO M4 (INKOSI ALBERT LUTHULI), TURN RIGHT INTO WEST STREET, LEFT INTO FIELD STREET, INTO QUEEN STREET AND PROCEED TO RANK104. FROM QUEEN STREET TAXI RANK, RIGHT INTO ALBERT STREET, LEFT INTO LEOPOLD STREET, LEFT INTO MARKET ROAD, DIRECT INTO THE M4 AND RETURN TO PHILANI VALLEY ALONG THE REMAINDER OF THE FORWARD



LGKZNG17-2019-JUL

REGION: ALL

3) Applicant: ROBERT DUMISANI MAPHUMULO ID NO. 5810106554089

Association: MALUKAZI TAXI ASSOCIATION

5) Existing Licence Holder: NOT APPLICABLE

ID NO. NOT APPLICABLE

Gazette Number: LGKZNG17-2019-JUL 2)

4) **Applicant Address:**

> UMLAZI 4031

Existing Licence Holder Address: 6)

NOT APPLICABLE

Type of application: NEW OPERATING LICENCE 7)

Vehicle Type: MINIBUS 9)

Operating Licence Number: LGKZN1203000138 8)

1 X 14 (SEATED) + 0 (STANDING) 10)

Region: NINGIZMU 2 11)

2206QE2209WC00049624 - FROM THE TAXI RANK, CORNER OF LOTUS AND POSTUM ROADS, ALONG POSTUM ROAD, PICKING UP AT THE TAXI STOPS NEAR THE INTERSECTION WITH ROADS 6,5,4,3 AND 2 AND PROCEED ALONG POSTUM ROAD, RIGHT INTO M35 LEFT INTO OLD MAIN ROAD, LEFT INTO ALEXANDRA AVENUE, LEFT INTO RANK C NEAR REDBRO CENTRE, DROP OFF AND PICK UP PASSENGERS AND RETURN TO MALUKAZI TAXI RANK 12.1 ALONG THE SAME ROUTE IN REVERSE

12.2 2209WC2209WC00049625 - ISIPINGO TO ISIPINGO

2209WC2209WC00049625 - ISIPINGO TO ISIPINGO
FROM THE TAXI RANK ON ROAD 2456, NEAR EZIMBOKODWENI RIVER, ALONG ROADS 2456, LEFT INTO ROAD 2462, PICKING UP AT DESIGNATED TAXI
STOPS, PROCEED ALONG 2456, PASSING ROADS 2464, 2462, EMAFEYZINI PRIMARY SCHOOL, 2456 AND 2403. TURN RIGHT INTO ROAD 2403 AND
PROCEED TO PICK NEAR ROAD 2430, TURN LEFT INTO ROAD 2455, RIGHT INTO 2472 AND PROCEED PASSING ROADS 2403 INTO 2472 INTO 2474
PASSING 2475 AND CONTINUE ALONG 2474 TO SOUTH SPINAL ROAD. TURN RIGHT INTO SOUTH SPINAL ROAD, LEFT INTO MR80, PICKING UP NEAR
ROAD 2448 AND M35. TURN LEFT INTO M35 AND PICK UP AT TAXI STOP ON M35 AND PROCEED ALONG M35, PICK UP NEAR ROAD 2103 (NEAR SHELL
GARAGE) AND PROCEED PASSING ROAD 108042, PASSING THE POWER STATION, LEFT AT THE FIRST ROBOT INTO OLD MAIN ROAD (ISIPINGO), LEFT
AT SECOND ROBOT INTO ALEXANDRA AVENUE AND PROCEED ALONG M35 AND PROCEED TO RANK C IN ISIPINGO (NEAR REDBRO CENTRE). AND
DESTLIPN ALONG THE SAME POLITE IN PEYEPSE RETURN ALONG THE SAME ROUTE IN REVERSE

2206QE21004R00049626 - PHILANI VALLEY TO DURBAN

2200GE210049020 - PHILANI VALLET TO DURBAIN FROM PHILANI VALLET TO DURBAIN FROM PHILANI VALLEY TO M35 TURN RIGHT INTO JEFFELS ROAD, CONTINUE TO WILCOX ROAD, TURN RIGHT INTO PROSPECTON ROAD AND TURN RIGHT INTO M2, AND PROCEED LEFT INTO M4 (INKOSI ALBERT LUTHULI), TURN RIGHT INTO WEST STREET, LEI INTO FIELD STREET, INTO QUEEN STREET AND PROCEED TO RANK104. FROM QUEEN STREET TAXI RANK, RIGHT INTO ALBERT STREET, LEFT INTO LEOPOLD STREET, LEFT INTO MARKET ROAD, DIRECT INTO THE MI AND RETURN TO PHILANI VALLEY ALONG THE REMAINDER OF THE FORWARD



LGKZNG17-2019-JUL

1)	Application Number: APP0113526	2)	Gazette Number: LGKZNG17-2019-JUL
3)	Applicant: T JAINARAIN ID NO. 6105035097089	4)	Applicant Address: PO BOX 699
	Association: ZAMUKULUNGISA-NDWEDWE TAXI OWNERS ASS.		VERULAM, DURBAN KWAZULU-NATAL KWA-ZULU NATAL 4340
5)	Existing Licence Holder: NOT APPLICABLE ID NO. NOT APPLICABLE	6)	Existing Licence Holder Address: NOT APPLICABLE
7)	Type of application: NEW OPERATING LICENCE	8)	Operating Licence Number: NOTAVAILABLE
9)	Vehicle Type: MINIBUS	10)	1 X 15 (SEATED) + 0 (STANDING)
11)	Region: GREATER NORTH		
12.1	2206U222027Q10047630 - VERULAM TO STANGER 5.1. FROM IRELAND STREET TAXI RANK PROCEED TO ROBOTS AT MOSS S SHALIMAR ROAD, JOINING CEMETARY ROAD, TURN RIGHT INTO P100, TUR RIGHT INTO BALCOM STREET AND RANK AT MARKET PLAZA AND RETURN 5.2. FROM IRELAND STREET TAXI RANK PROCEED TOWARDS BY GARAGE, 5.1.5.3 FROM IRELAND STREET TAXI RANK PROCEED STRAIGHT TOWARDS R74, TURN LEFT INTO KING GEORGE ROAD, TURN LEFT K/MARKET PLAZA	N LEFT R VIA THE TURN RIG BP GAR	102, TURN LEFT INTO CHIEF ALBERT LUTHULI STREET, TURN SAME AS ABOVE 9HT INTO INANDA ROAD, TURN RIGHT R02, FROM R102 SAME AS AGE, JOINING OLD MIAN ROAD (M27), TURN LEFT N2, TURN LEFT
12.2	2206U22202H100047629 - VERULAM TO TONGAAT FROM IRELAND STREET TAXI RANK PROCEED TO ROBOT AT MOSSS STRE SHALIMAR BECOMING CEMETARY ROAD, TURN RIGHT INTO P100, TURN LE TONGAAT TAXI RANK AND RETURN VIA THE SAME ROUTE. FROM IRELAND TAXI RANK PROCEED STRAIGHT UP TO BP GARAGE, TURN PROCEED TO TONGAAT, LEFT INTO MARKET LANE TO TONGAAT TAXI RAN	FT INTO RIGHT II	R102, PROCEED TO TONGAAT, TURN LEFT TO MARKET LANE TO NTO INANDA ROAD, AT THE ROBOT, TURN RIGHT INTO 1802 AND
12.3	2206U22206LS00047628 - NDWEDWE TO DURBAN		
	FROM NDWEDWE MISSION ON D1514, TURN RIGHT INTO P100, PROCEED S CANELANDS, TURN RIGHT INTO CEMETARY ROAD BECOMING SHALIMAR F TURN AROUND AT THE RANK AND PROCEED STRAIGHT ON IRELAND STRE TURN LEFT INTO N2 SOUTHBOUND, LEFT NORTH COAST ROAD BECOMING TURN RIGHT PRINCE EDWARD STREET AND RANK ALTERNATIVE FROM M41, TURN LEFT M4, JOINING STANGER STREET, TURN RIGHT INTO PRINCE EDWARD STREET AND RANK3.2.FROM NDWEDWE MISSION ON D1: NDWEDWE COURT, COTTONLANDS, CANELANDS, TURN RIGHT INTO CEME TURN LEFT INTO IRELAND STREET, TURN AROUND AT THE RANK AND PRORIGHT M4 AND FROM M4 SAME AS 3.1.	ROAD, TU EET, TURI EUMGENI ORDINAN 514, TURI ETARY RO	RN LEFT, PASS MOSS STREET, TURN LEFT INTO IRELAND STREET, N RIGHT INTO INANDA ROAD, TURN LEFT R02, JOINING M41 EITHER I ROAD, TURN RIGHT LEOPOLD STREET, TURN LEFT GREY STREET, NCE ROAD, TURN LEFT INTO GREY STREET, TURN RIGHT INTO N LEFT P100, PROCEED STRAIGHT TO NDWEDWE TAXI RANK, DAD BECOMING SHALIMAR ROAD, TURN LEFT INTO MOSS STREET,
12.4	2206U22206RK00047646 - VERULAM TO PINETOWN FROM IRELAND STREET TAXI RANK PROCEED STRAIGHT UP TO BP GARAC LEFT N2 SOUTHBOUND, LEFT INTO INANDA ROAD / UMGENI ROAD, OFF-RA ROAD (M19), TURN RIGHT INTO OLD MAIN ROAD, TURN LEFT INTO ANDERS SAME ROUTE.	MP, STR.	AIGHT INTO UMGENI SERVICE ROAD, TURN RIGHT INTO UMGENI
12.5	2206U22206U200047626 - VERULAM TO CANELANDS FROM IRELAND STREET TAXI RANK, PROCEED TO ROBOT AT MOSS STREI INTO SHALIMAR ROAD, TURN LEFT INTO CEMETARY ROAD, LEFT P100, LEF ROAD, LEFT INTO NYALA ROAD, RIGHT INTO LARSON ROAD, BECOMING NI AROUND, AND BACK TO P100 AND RETURN TO VERULAM TAXI RANK ON THOR	T NEW G EW GLAS	LASGLOW ROAD BECOMING LARSON ROAD, LEFT INTO DUIKER GLOW ROAD, LEFT P100, LEFT INTO STATION PARK ROAD, TURN
	FROM IRELAND STREET TAXI RANK PROCEED TO BP GARAGE, TURN RIGHP100, TURN LEFT INTO NEW GLASGLOW ROAD BECOMING LARSON ROAD, RIGHT INTO LARSON ROAD BECOMING NEW GLASGLOW ROAD, TURN LEFPARK ROAD BACK TO P100 AND RETURN TO VERULAM TAXI RANK ON THE	TURN LE T P100, T	EFT INTO DUIKER ROAD, TURN LEFT INTO NYALA ROAD, TURN URN LEFT INTO PARK STATION ROAD, TURN AROUND ON STATION
12.6	2206U22206U200047627 - VERULAM - NDWEDWE MISSION		
	FROM IRELAND STREET TAXI RANK PROCEED TO ROBOT, TURN RIGHT INTROAD, TURN LEFT AT 1600, PASS CANEL/ LEFT D1514, TURN AROUND AT D1570 AND RETURN TO VERLAM ON THE SA OR	ANDS, CO AME ROU	OTTONLANDS, NDWEDWE COURT, NDWEDWE TAXI RANK, TURN TE.
	FROM IRELAND STREET TAXI RANK PROCEED TOWARDS BP GARAGE, TUP PASS CANELANDS, COTTONLANDS, NDWEDWE COURT, NDWEDWE TAXI R VERULAM TAXI RANK ON THE SAME ROUTE.		
12.7	2206U22206U220047633 - VERULAM TO MORELAND FROM IRELAND STREET TAXI RANK PROCEED TO ROBOT AT MOSS STREE SHALIMAR ROAD JOINING CEMETARY ROAD, TURN RIGHT P100, STRAIGHT TURN AROUND AT D575 AND RETURN TO VERULAM TAXI RANK ON THE SAFROM IRELAND STREET TAXI RANK PROCEED STRAIGHT TO BP GARAGE, WICK STREET (P99), PASSING BARRS FLAT, UMDLOTI SCHOOL, TURN ARO	TO JOIN ME ROUT TURN RIC	.WICK STREET (P99), PASSING BARRS FLAT, UMDLOTI SCHOOL, EE 3HT INTO INANDA ROAD, TURN RIGHT INTO R102, TURN RIGHT INTO
12.8	2206U22206U200047635 - VERULAM TO COTTONLANDS FROM IRELAND STREET TAXI RANK PROCEED TO THE ROBOT AT MOSS S' INTO SHALIMAR ROAD, TURN LEFT INTO CEMETARY ROAD, TURN LEFT PIO ROUTEFROM IRELAND STREET TAXI RANK PROCEED STRAIGHT TO BP GA P100, TURN LEFT L368 AND RETURN TO VERULAM TAXI RANK ON THE SAM	TREET, TO 00, TURN RAGE, TO	URN RIGHT INTO MOSS STREET, AT FOUR WAY STOP TURN RIGHT LEFT L368 AND RETURN TO VERULAM TAXI RANK ON THE SAME JRN RIGHT INTO INANDA ROAD, TURN RIGHT ROZ, TURN LEFT
12.9	2206U22206U200047638 - VERULAM - RIVERVIEW FROM IRELAND STREET TAXI RANK PROCEED TO ROBOT AT MOSS STREE JOINING MISSION ROAD, PASS UMHLOTI HEIGHTS, MISSION ROAD BECOM MOSS STREET, TURN LEFT INTO IRELAND STREET AND RANK AT THE VER	ING EST	JARY DRIVE, TURN LEFT INTO RUSSOM STREET, TURN LEFT INTO



LGKZNG17-2019-JUL

REGION: ALL

12.10

2206U22206U200047639 - VERULAM TO NDWEDWE / INTAPHUKA / SMAMANE FROM IRELAND STREET TAXI RANK PROCEED TO ROBOT AT MOSS STREET, TURN RIGHT INTO MOSS STREET, AT FOUR WAY STOP TURN RIGHT INTO SHALIMAR ROAD, TURN LEFT INTO CEMETARY ROAD, TURN LEFT P100, TURN LEFT EITHER AT D1601, D1574 (ANOTHER LEFT AT D1600) AND D1600 TO JOIN D1515, TURN RIGHT INTO P713, TURN LEFT P100, TURN AROUND AT THE NDWEDWE TAXI RANK ON P100, PROCEED ON P100 AND TURN RIGHT INTO CEMETARY ROAD, JOINING SHALIMAR ROAD, TURN LEFT INTO MOSS STREET, TURN LEFT INTO IRELAND STREET AND RANK AT THE VERULAM

FROM IRELAND STREET TAXI RANK PROCEED STRAIGHT UP TO BP GARAGE, TURN RIGHT INTO INANDA ROAD, TURN RIGHT R02, TURN LEFT P100, TURN LEFT EITHER AT D1601, D1574, ANOTHER LEFT AT D1600 AND D1600 TO JOIN D1515, TURN RIGHT P713, TURN AROUND AT THE NDWEDWE TAXI RANK ON P100, PROCEED ON P100 AND TURN RIGHT R102, TURN LEFT INTO INANDA ROAD, TURN LEFT INTO IRELAND STREET TAXI RANK AND RANK AT THE VERULAM TAXI RANK

12.11 2206U22206U200047642 - VERULAM TO UMFOLOSI

2206U2206U22004/642 - VERULAM TO UMIPOLOSI
FROM IRELAND STREET TAXI RANK, PROCEED TO ROBOT AT MOSS STREET, TURN RIGHT INTO MOSS STREET, AT FOURWAY STOP, TURN LEFT INTO
RUSSOM STREET, TURN RIGHT INTO TODD STREET, BECOMING P88, TURN RIGHT P521, TURN LEFT INTO UMFOLOSI SETTLEMENT, ACCESS ROAD
NEAR UMDLOTI RIVER BRIDGE, TURN AROUND AT THE SETTLEMENT AND RETURN TO VERLAM TAXI RANK ON THE SAME ROUTE. FROM IRELAND
STREET TAXI RANK, PROCEED STRAIGHT, TURN RIGHT INTO TODD STREET, BECOMING P88, TURN RIGHT P521, TURN LEFT INTO UMFOLOSI
SETTLEMENT, ACCESS (NEAR MDLOTI RIVER BRIDGE), TURN AROUND AT THE SETTLEMENT AND RETURN TO VERULAM TAXI RANK ON THE SAME

2206U22206U200047643 - VERULAM TO EMONA FROM IRELAND STREET TAXI RANK, PROCEED TO ROBOT AT MOSS STREET, TURN RIGHT INTO MOSS STREET, AT FOURWAY STOP, TURN RIGHT AT SHALIMAR ROAD, TURN LEFT AT CEMETARY ROAD, TURN LEFT AT P00, TURN RIGHT D1653, TURN LEFT D865, TURN AROUND AT D864 AND RETURN TO VERULAM TAXI RANK ON THE SAME ROUTE. FROM IRELAND STREET TAXI RANK, PROCEED STRAIGHT UP TO BP GARAGE, TURN RIGHT INTO INANDA ROAD, TURN RIGHT R102, TURN LEFT AT P100, TURN RIGHT D1653, TURN LEFT D865, TURN AROUND AT D864 AND RETURN TO VERULAM TAXI

12.13 2206U22206U800047640 - NDWEDWE TO UMHLANGA ROCKS

2206U22206U800U4/640 - NDWEDWE TO UMHLANGA ROCKS
FROM NDWEDWE TAXI RANK PROCEED STRAIGHT ON P100, PASSING MAVELA, COTTONLANDS, CANELANDS, TURN RIGHT CEMETARY ROAD, JOINING
SHALIMAR ROAD, TURN LEFT INTO MOSS STREET, TURN RIGHT INTO IRELAND STREET, JOINING OLD MAIN ROAD (M27), TURN RIGHT N2, TURN LEFT
M41, TURN LEFT AT UMHLANGA ROCKS DRIVE, TURN LEFT AT RIDGE ROAD, INTO UMHLANGA ROCKS TAXI RANK AND RETURN VIA THE SAME ROUTE.
FROM NDWEDWE TAXI RANK PROCEED STRAIGHT ON P100, PASSING MAVELA, COTTONLANDS, CANELANDS, TURN RIGHT R102, JOINING M41, TURN
LEFT AT UMHLANGA ROCKS DRIVE, TURN LEFT AT RIDGE ROAD INTO UMHLANGA ROCKS TAXI RANK AND RETURN VIA THE SAME ROUTE.

2206U2239QWS00047632 - VERULAM TO HAZELMERE FROM IRELAND STREET TAXI RANK PROCEED TO ROBOT AT MOSS STREET, TURN RIGHT INTO MOSS STREET, AT FOURWAY STOP, TURN RIGHT INTO 12.14

SHALIMAR ROAD, TURN LEFT INTO CEMETARY ROAD, TURN LEFT INTO P100, TURN LEFT INTO NEW GLASGOW ROAD BECOMING LARSON ROAD (P530), JOINING P239, TURN AROUND AT THE DAM'S GATE AND RETURN TO VERULAM TAXI RANK ON THE SAME ROUTE.OR FROM IRELAND STREET TAXI RANK PROCEED TO BP GARAGE, TURN RIGHT INTO INANDA ROAD, AT THE ROBOT TURN RIGHT INTO R02, TURN LEFT INTO P100, TURN LEFT INTO P100, TURN LEFT INTO P100 TURN GATE AND RETURN TO VERULAM TAXI RANK ON THE SAME ROUTE.



LGKZNG17-2019-JUL

REGION: ALL

Application Number: APP0113657

Applicant: □ IMPUMELELO CABS (PTY) LTD **ID NO**. 2013/146460/07 3)

Association: NOT AVAILABLE

Existing Licence Holder: NOT APPLICABLE **ID NO.** NOT APPLICABLE 5)

Type of application: NEW OPERATING LICENCE 7)

Vehicle Type: OTHER 9)

12.1

Region: DURBAN CENTRAL 11)

Gazette Number: LGKZNG17-2019-JUL 2) 4)

Applicant Address: 63B LENHAM DRIVE LENHAM, PHOENIX DURBAN 4068

Existing Licence Holder Address: 6)

NOT APPLICABLE

Operating Licence Number: 1280664 8)

1 X 4 (SEATED) + 0 (STANDING) 10)

KZPRERC2776450 - FROM RANK NO 9 COMMERCIAL ROAD TO POINTS WITHIN A RADIUS OF 50 (FIFTY) KILOMETRES THEREFROM AND RETURN TO RANK NO 9 COMMERCIAL ROAD DURBAN.



LGKZNG17-2019-JUL

1)	Application Number: APP0113693	2)	Gazette Number: LGKZNG17-2019-JUL
3)	Applicant: VZ MSINGA ID NO. 6812275570085 Association: NHLABANE TAXI ASSOCIATION	4)	Applicant Address: P O BOX 761 RICHARDS BAY 3900
5)	Existing Licence Holder: BN MADELA ID NO. 5506275610088	6)	Existing Licence Holder Address: P O BOX 101028 MEERENSEE 3901
7)	Type of application: NORMAL TRANSFER	8)	Operating Licence Number: LGKZN0703000449
9)	Vehicle Type: MINIBUS	10)	1 X 15 (SEATED) + 0 (STANDING)
11)	Region: UTHUNGULU		
12.1	2209Q922074410052128 - NHLABANE TO MTUBATUBA		
	FROM SOKHULU TAXI RANK INTO ZM 350, TURN RIGHT TO N2 - R102	TO MTUBATUBA	A TAXI RANK DIRECT AND RETURN.
12.2	2209Q92207UV10052129 - NHLABANE TO KWAMBONAMBI FROM SOKHULU TAXI RANK INTO ZM 350, CONTINUE WITH ZM 350 A	ND CROSS N2 R	1102 TO KWA-MBONAMBI TAXI RANK, DIRECT AND RETURN.
12.3	2209Q92207W300052130 - NHLABANE TO RICHARDS BAY FROM SOKHULU TAXI RANK INTO ZM350, TURN LEFT TO P515, CONTINUE WITH P515, JOIN WITH D1559, TURN RIGHT INTO RBM ROAD, CONTINUE WITH P515, VIA MEERENSEE, DROP PASSENGERS ONLY, ANGLERS ROD, RIGHT TO JOHN ROSS PARKWAY 84 TO CBD TAXI RANK, RICHARDSBAY, DIRECT AND RETURN.		
12.4	2209Q92207XJ00052131 - NHLABANE TO EMPANGENI FROM SOKHULU TAXI RANK INTO ZM350, LEFT TO P515, RIGHT TO R WITH R34 TO EMPANGENI, A-RANK, DIRECT AND RETURN.	RBM ROAD, VIA N	MEERENSEE, DROP PASSENGERS ONLY, ANGLERS ROD, CONTINUE



LGKZNG17-2019-JUL

REGION: ALL

1)	Application Number: APP0113699	2)	Gazette Number: LGKZNG17-2019-JUL
3)	Applicant: SR JILI ID NO. 8009236147081 Association: HOPEWELL TAXI ASSOCIATION	4)	Applicant Address: 44 JUPITER ROAD NORTHDALE PMB KWA-ZULU NATAL 3200
5)	Existing Licence Holder: NOT APPLICABLE ID NO. NOT APPLICABLE	6)	Existing Licence Holder Address: NOT APPLICABLE
7)	Type of application: NEW OPERATING LICENCE	8)	Operating Licence Number: LGKZN0403002164
9)	Vehicle Type: MINIBUS	10)	1 X 15 (SEATED) + 0 (STANDING)
11)	Region: UMGUNGUNDLOVU		
12.1	22068T21004R10047686 - HOPEWELL TO DURBAN		
	INBOUND (OUTBOUND) FROM (ORIGIN): HOPEWELL TAXI RANK P117 (KPX0) OUTBOUND (RETURN) FROM (ORIGIN): DURBAN VIA N3, P338, P117 TO (DES		
12.2	22068T2100D510047689 - HOPEWELL TO MATATIELE		
	INBOUND FROM: HOPEWELL TAXI RANK P117 (KPX0001) VIA P117, P338, MR5, DURBAN, CHILLEY, SHEPSTONE, RETURN SHEPSTONE, MR5, (N2) TO MATATIELE.		
	OUTBOUND FROM: MATATIELE VIA (Nº), MR5, SHEPSTONE, RETURN SHEPTAXI RANK P117 (KPX0001).	STONE, (CHILLEY, DURBAN, MR5, P388, P117 TO (DESTINATION): HOPEWELL
12.3	22068T2100H300047690 - HOPEWELL TO PIETERMARITZBURG.	·	
	INBOUND FROM: HOPEWELL TAXI RANK P117(KPX0001) VIA P117, P338, MR5, RICHMOND, ALEXANDRA, COLLEGE, WEST, BERG TO BERG STREET RANK NO.4-JAMES TO EAST(KPC0027).		
	OUTBOUND FROM: BERG STREET RANK NO.4-JAMES TO EAST (KPC0027) VMR5,P338, P117 TO HOPEWELL TAXI RANK P117 (KPX001).	'IA BERG	, EAST, PIETERMARITZ, WEST, COLLEGE, ALEXANDRA, RICHMOND,

CONDITIONS: NO PICKING UP OR SETTING DOWN OF PASSENGERS BETWEEN EAST AND FOXHILL ON BOTH FORWARD AND RETURN TRIPS.



LGKZNG17-2019-JUL

REGION: ALL

Application Number: APP0113700 1) 3) Applicant: RB HLELA ID NO. 6207175663082

Association: ZAMUKULUNGISA-NDWEDWE TAXI OWNERS ASS.

Existing Licence Holder: NOT APPLICABLE 5) **ID NO. NOT APPLICABLE**

Type of application: NEW OPERATING LICENCE 7)

9) Vehicle Type: MINIBUS TAXI Region: GREATER NORTH 11)

Existing Licence Holder Address: 6)

Gazette Number: LGKZNG17-2019-JUL

NOT APPLICABLE

Applicant Address:

4 SAIB PLACE

FAIRBREEZE 4399

8) Operating Licence Number: LGKZN1403000129

10) 1 X 9-16 (SEATED) + 0 (STANDING)

12.1

2206U22206U200047638 - VERULAM - RIVERVIEW
FROM IRELAND STREET TAXI RANK PROCEED TO ROBOT AT MOSS STREET, TURN RIGHT INTO MOSS STREET, TURN RIGHT INTO RUSSOM STREET,
JOINING MISSION ROAD, PASS UMHLOTI HEIGHTS, MISSION ROAD BECOMING ESTUARY DRIVE, TURN LEFT INTO RUSSOM STREET, TURN LEFT INTO MOSS STREET, TURN LEFT INTO IRELAND STREET AND RANK AT THE VERULAM TAXI RANK.

2)

4)

12.2 2206U22206U200047639 - VERULAM TO NDWEDWE / INTAPHUKA / SMAMANE

2206U22206U2200047639 - VERULAM TO NDWEDWE / INTAPHUKA / SMAMANE
FROM IRELAND STREET TAXI RANK PROCEED TO ROBOT AT MOSS STREET, TURN RIGHT INTO MOSS STREET, AT FOUR WAY STOP TURN RIGHT INTO
SHALIMAR ROAD, TURN LEFT INTO CEMETARY ROAD, TURN LEFT PHOO, TURN LEFT EITHER AT DI601, D1574 (ANOTHER LEFT AT DI600) AND D1600 TO
JOIN D1515, TURN RIGHT INTO P713, TURN LEFT P100, TURN AROUND AT THE NDWEDWE TAXI RANK ON P100, PROCEED ON P100 AND TURN RIGHT
INTO CEMETARY ROAD, JOINING SHALIMAR ROAD, TURN LEFT INTO MOSS STREET, TURN LEFT INTO IRELAND STREET AND RANK AT THE VERULAM TAXI RANK

FROM IRELAND STREET TAXI RANK PROCEED STRAIGHT UP TO BP GARAGE, TURN RIGHT INTO INANDA ROAD, TURN RIGHT RI02, TURN LEFT P100, TURN LEFT EITHER AT D1601, D1574, ANOTHER LEFT AT D1600 AND D1600 TO JOIN D1515, TURN RIGHT P713, TURN AROUND AT THE NDWEDWE TAXI RANK ON P100, PROCEED ON P100 AND TURN RIGHT R102, TURN LEFT INTO INANDA ROAD, TURN LEFT INTO IRELAND STREET TAXI RANK AND RANK

12.3 2206U22206U200047627 - VERULAM - NDWEDWE MISSION

> FROM IRELAND STREET TAXI RANK PROCEED TO ROBOT, TURN RIGHT INTO MOSS STREET, AT THE FOURWAY STOP TURN RIGHT INTO SHALIMAR ROAD, TURN LEFT AT CEMETARY ROAD, TURN LEFT AT 800, PASS CANELANDS, COTTONLANDS, NDWEDWE COURT, NDWEDWE TAXI RANK, TURN LEFT D1514, TURN AROUND AT D1570 AND RETURN TO VERLAM ON THE SAME ROUTE.

FROM IRELAND STREET TAXI RANK PROCEED TOWARDS BP GARAGE, TURN RIGHT INTO INANDA ROAD, TURN RIGHT INTO 18 02, TURN LEFT AT P100, PASS CANELANDS, COTTONLANDS, NDWEDWE COURT, NDWEDWE TAXI RANK, TURN LEFT 13 514, TURN AROUND AT 13 570, AND RETURN TO VERULAM TAXI RANK ON THE SAME ROUTE.

2206U22206LS00047628 - NDWEDWE TO DURBAN

FROM NDWEDWE MISSION ON D1514, TURN RIGHT INTO P100, PROCEED STRAIGHT, PASS NDWEDWE TAXI RANK, NDWEDWE COURT, COTTONLANDS, CANELANDS, TURN RIGHT INTO CEMETARY ROAD BECOMING SHALIMAR ROAD, TURN LEFT, PASS MOSS STREET, TURN LEFT INTO IRELAND STREET, TURN AROUND AT THE RANK AND PROCEED STRAIGHT ON IRELAND STREET, TURN RIGHT INTO INANDA ROAD, TURN LEFT R02, JOINING M41 EITHER TURN LEFT INTO N2 SOUTHBOUND, LEFT NORTH COAST ROAD BECOMING UMGENI ROAD, TURN RIGHT LEOPOLD STREET, TURN LEFT GREY STREET, TURN RIGHT PRINCE EDWARD STREET AND RANK

TURN RIGHT PRINCE EDWARD STREET AND RANK
ALTERNATIVE
FROM M41, TURN LEFT M4, JOINING STANGER STREET, TURN RIGHT INTO ORDINANCE ROAD, TURN LEFT INTO GREY STREET, TURN RIGHT INTO
PRINCE EDWARD STREET AND RANK3.2.FROM NDWEDWE MISSION ON D1514, TURN LEFT P100, PROCEED STRAIGHT TO NOWEDWE TAXI RANK,
NDWEDWE COURT, COTTONLANDS, CANELANDS, TURN RIGHT INTO CEMETARY ROAD BECOMING SHALIMAR ROAD, TURN LEFT INTO MOSS STREET,
TURN LEFT INTO IRELAND STREET, TURN AROUND AT THE RANK AND PROCEED STRAIGHT ON IRELAND STREET, JOINING OLD MAIN ROAD (M27), RIGHT M4 AND FROM M4 SAME AS 3.1.

12.5

2206U22202H100047629 - VERULAM TO TONGAAT
FROM IRELAND STREET TAXI RANK PROCEED TO ROBOT AT MOSSS STREET, TURN RIGHT INTO MOSS STREET AT FOUR WAY STOP, TURN RIGHT INTO
SHALIMAR BECOMING CEMETARY ROAD, TURN RIGHT INTO P100, TURN LEFT INTO R102, PROCEED TO TONGAAT, TURN LEFT TO MARKET LANE TO
TONGAAT TAXI RANK AND RETURN VIA THE SAME ROUTE.
FROM IRELAND TAXI RANK PROCEED STRAIGHT UP TO BP GARAGE, TURN RIGHT INTO INANDA ROAD, AT THE ROBOT, TURN RIGHT INTO \$\frac{1}{1}\text{RO2} AND
PROCEED TO TONGAAT, LEFT INTO MARKET LANE TO TONGAAT TAXI RANK AND RETURN VIA THE SAME ROUTE.

2206U222027Q10047630 - VERULAM TO STANGER 12.6

2206U222027Q10047630 - VERULAM TO STANGER
5.1. FROM IRELAND STREET TAXI RANK PROCEED TO ROBOTS AT MOSS STREET, TURN RIGHT INTO MOSS STREET AT FOUR WAY STOP, TURN RIGHT SHALIMAR ROAD, JOINING CEMETARY ROAD, TURN RIGHT INTO P100, TURN LEFT R102, TURN LEFT INTO CHIEF ALBERT LUTHULI STREET, TURN RIGHT INTO BALCOM STREET AND RANK AT MARKET PLAZA AND RETURN VIA THE SAME AS ABOVE
5.2.FROM IRELAND STREET TAXI RANK PROCEED TOWARDS BP GARAGE, TURN RIGHT INTO INANDA ROAD, TURN RIGHT N02, FROM R102 SAME AS 5.1.5.3.FROM IRELAND STREET TAXI RANK PROCEED STRAIGHT TOWARDS BP GARAGE, JOINING OLD MIAN ROAD (M27), TURN LEFT N2, TURN LEFT R74, TURN LEFT INTO KING GEORGE ROAD, TURN LEFT K/MARKET PLAZA RANK AND RETURN ON THE SAME ROUTE

2206U22206U200047633 - VERULAM TO MORELAND 12.7

2206U22206U2200047633 - VERULAM TO MORELAND
FROM IRELAND STREET TAXI RANK PROCEED TO ROBOT AT MOSS STREET, TURN RIGHT INTO MOSS STREET, AT FOUR WAY STOP, TURN RIGHT INTO
SHALIMAR ROAD JOINING CEMETARY ROAD, TURN RIGHT P100, STRAIGHT TO JOIN WICK STREET (P99), PASSING BARRS FLAT, UMDLOTI SCHOOL,
TURN AROUND AT D575 AND RETURN TO VERULAM TAXI RANK ON THE SAME ROUTE.
FROM IRELAND STREET TAXI RANK PROCEED STRAIGHT TO BP GARAGE, TURN RIGHT INTO INANDA ROAD, TURN RIGHT INTO FI02, TURN RIGHT INTO
WICK STREET (P99), PASSING BARRS FLAT, UMDLOTI SCHOOL, TURN AROUND AT 1875 AND RETURN TO VERULAM TAXI RANK ON THE SAME ROUTE.

2206U22206U200047635 - VERULAM TO COTTONLANDS FROM IRELAND STREET TAXI RANK PROCEED TO THE ROBOT AT MOSS STREET, TURN RIGHT INTO MOSS STREET, AT FOUR WAY STOP TURN RIGHT INTO SHALIMAR ROAD, TURN LEFT INTO CEMETARY ROAD, TURN LEFT P100, TURN LEFT L368 AND RETURN TO VERULAM TAXI RANK ON THE SAME ROUTEFROM IRELAND STREET TAXI RANK PROCEED STRAIGHT TO BP GARAGE, TURN RIGHT INTO INANDA ROAD, TURN RIGHT R102, TURN LEFT P100, TURN LEFT L368 AND RETURN TO VERULAM TAXI RANK ON THE SAME ROUTE.

12.9

2206U22206RK00047646 - VERULAM TO PINETOWN
FROM IRELAND STREET TAXI RANK PROCEED STRAIGHT UP TO BP GARAGE, TURN RIGHT INTO INANDA ROAD, TURN LEFT RI02, JOINING M41, TURN
LEFT N2 SOUTHBOUND, LEFT INTO INANDA ROAD / UMGENI ROAD, OFF-RAMP, STRAIGHT INTO UMGENI SERVICE ROAD, TURN RIGHT INTO UMGENI
ROAD (M19), TURN RIGHT INTO OLD MAIN ROAD, TURN LEFT INTO ANDERSON ROAD AND RANK, RETURN BACK TO VERULAM TAXI RANK ON THE SAME ROUTE



LGKZNG17-2019-JUL

1)	Application Number: APP0113701	2)	Gazette Number: LGKZNG17-2019-JUL
3)	Applicant: B DANISA ID NO. 4904135636081 Association: KRANSKOP TAXI ASSOCIATION	4)	Applicant Address: PO BOX 222 KRANSKOP KWA-ZULU NATAL KWA-ZULU NATAL 3268
5)	Existing Licence Holder: NOT APPLICABLE ID NO. NOT APPLICABLE	6)	Existing Licence Holder Address: NOT APPLICABLE
7)	Type of application: NEW OPERATING LICENCE	8)	Operating Licence Number: LKNKZN0126550
9)	Vehicle Type: MINIBUS TAXI	10)	1 X 9-16 (SEATED) + 0 (STANDING)
11)	Region: UMGUNGUNDLOVU		
12.1	2207KA2206LS10054162 - KRANSKOP TO DURBAN AND RETURN:		
	FROM KRANSKOP TAXI RANK TURN RIGHT TO ALWYN STREET, FROM ALWY STANGER. FROM STANGER JOIN N2 STRAIGHT TO DURBAN FROM N2 TURN ROAD AND TURN RIGHT TO LEOPOLD ROAD FROM THERE TO M13 BEREA, T NORTH COAST ALICE STREET TO YMCA RANK IN DURBAN AND RETURN.	LEFT TO	M41 AND TURN LEFT TO M4, JOIN M17 FROM M4 TO UMNGENI
12.2	2207KA2207XJ10054164 - KRANSKOP TO EMPANGENI AND RETURN		
	FROM KRANSKOP TAXI RANK TO ALWYN STREET TURN RIGHT TO MAN ROA P110, TURN LEFT TO R102, FROM P110 STRAIGHT TO GINGINDLOVA AND LEI RAIL TAXI RANK OFF LOAD AND CONTINUE TO EMPANGENI TOP RANK, FRO ROAD TO MAXWELL STREET AND THEN TURN LEFT TO BYNNE STREET AND	FT R66 T M EMPA	O RIGHT R102 AGAIN STRAIGHT TO EMPANGENI, AT EMPANGENI MGENI RAIL TAXI RANK TURN RIGHT TO TANNER ROAD TO MAIN
12.3	2207KA2206WA10054166 - FROM KRANSKOP TO MANDINI AND RETURN		
	FROM KRANSKOP TAXI RANK TO ALWYN STREET FROM ALWYN STREET TU FROM R102 TOP P415 AND TURN RIGHT TO P459 AND LEFT MANDINI TAXI RA		
12.4	2207KA22027Q10054167 - KRANSKOP TO STANGER AND RETURN.		
	FROM KRANSKOP TAXI RANK TO ALWYN STREET AND TURN TO MAIN ROAD STANGER AT STANGER R4 TURN RIGHT KINGSHAKA ROAD AND LEFT LINK STANGER TAXI RANK AND RETURN.	, FROM ROAD F	MAIN ROAD TURN LEFT IT4 PASS MAPHUMALO STRAIGHT TO ROM LINK ROAD TURN RIGHT TO BALCOMB STREET AND RIGHT TC
12.5	2207KA2207KA00054169 - KRANSKOP TO MAPHUMALO AND RETURN.		
	FROM KRANSKOP TAXI RANK JOIN ALWYN STREET AND RIGHT MAIN ROAD, DROP RIGHT TO KWAMAPHUMALO. FROM R74 TURN RIGHT D893 TO MAPHU		
12.6	2207KA2202C700054172 - KRANSKOP TO GREYTOWN. FROM KRANSKOP TAXI RANK TURN RIGHT ALWYN STREET, FROM ALWYN STREET TURN RIGHT MAIN ROAD AND TURN RIGHT R74 STRAIGHT TO GREYTOWN FROM DURBAN STREET TURN LEFT MAIKLAND STREET AND TURN RIGHT SARGEANT STREET TO GREYTOWN TAXI RANK AND RETURN.		
12.7	2202C722068T10054174 - KRANSKOP TO PIETERMARITZBURG AND RETURN		
	FROM KRANSKOP TAXI RANK TURN RIGHT ALWYN STREET AND JOIN MAIN R33 TO LEFT MISPAH R33 DELIVER PASSENGERS TO PIETERMARITZBURG O PIETERMARITZBURGIN CHURCH STREET AND DELIVER THE PASSENGERS	N R33 R	OAD, PICK AND DROP NEW HANOVER, MPOLWENI UNTIL
12.8	2207KA2207EP10054176 - KRANSKOP TO NKANDLA AND RETURN. FROM KRANSKOP TAXI RANK TURN RIGHT ALWYN STREET AND LEFT TO MAIN ROAD FROM MAIN ROAD TURN LEFT P162 PICK AND DROP MAKHABELENI , DOLWANE AND NSUZE AREA TO NKANDLA TURN RIGHT HADEBE STREET THEN RIGHT TO NKANDLA TAXI RANK AND RETURN.		
12.9	2207KA2207KA00054178 - KRANSKOP TO NTUNJAMBALI AND RETURN.		
	FROM KRANSKOP TAXI RANK TURN RIGHT ALWYN STREET TO MAIN ROAD, AND DROP AND RETURN.	TURN LE	EFT TO MAIN ROAD STRAIGHT TO 1338 NTUNJAMBILI RANK PICK
12.10	2207KA2207KA00054180 - KRANSKOP TO NDONDONDWANE AND RETURN		
	FROM KRANSKOP TAXI RANK TURN RIGHT ALWYN STREET AND THEN TO M NDONDONWANE TAXI RANK USING D881 AND RETURN - PICK AND DROP.	AIN ROA	ND , TAKE LEFT FROM ALWYN AND PASS NTUNJAMBILI TO
12.11	2207KA1205GJ10054181 - KRANSKOP TO JOHANNESBURG AND RETURN.		
	FROM KRANSKOP TAXI RANK JOIN ALWYN STREET AND TURN RIGHT AT MA WEENEN, JOIN R104 TO N11, FROM N11 TO N3 AND M1 IN JOHANNESBURG F COMMITION INTO WANDERES TAXI AND RETURN.	IN ROAL	D STRAIGHT TO R4 TURN RIGHT AT R74 PASS GREYTOWN TO JOIN JOE SLOVO STREET TO ANDERSON STREET AND THEN TO



LGKZNG17-2019-JUL

REGION: ALL

Application Number: APP0113702 1)

Applicant: EMM ZUNGU 3) ID NO. 6401185412081 Association: NOT AVAILABLE

Existing Licence Holder: NOT APPLICABLE 5)

ID NO. NOT APPLICABLE

Gazette Number: LGKZNG17-2019-JUL 2)

4) Applicant Address: **NEWCASTLE** 2940

Existing Licence Holder Address: 6)

NOT APPLICABLE

Type of application: NEW OPERATING LICENCE 7)

9) Vehicle Type: OTHER Region: UTHUKELA

11)

Operating Licence Number: NOTAVAILABLE 8)

10) 1 X 0 (SEATED)

12.1

KZPRERC2789925 - SCHOLARS AND THEIR PERSONAL EFFECTS:
F1148, SECTION 6, MADADENI TO ANGEL'S ACADEMY
STARTING AT HOUSE NUMBER P148, IN SECTION 6, MADADENI WITH ONE (1) CHILD THEN MOVE DOWN THE STREET TAKE A LEFT ON THE STREET
CORNER, FURTHER UP THE STREET TAKE ANOTHER LEFT THEN THERE'S A STOP AT #157 SECTION 6 FOR ONE CHILD. IT WILL THEN HEAD STRAIGHT
THROUGH MAD3 STREET THEN TAKE A LEFT ON THE SECOND STREET MOVING ALONG AND TAKE A FIRST TURN ON THE RIGHT STREET FOR TWO2)
CHILD REN AT THE P1243 SECTION 6. THE TRANSPORT THEN MAKES A U-TURN AND THEN TURNS RIGHT AND THEN HEADS STRAIGHT UNTIL TURN
RIGHT GO FURTHER AND TURN LEFT THEN REACH F785 SECTION 6 PICKING UP ONE (1) CHILD THEN THE TRANSPORT GOES THROUGH THE NKOSI
HADEBE STREET AND TURN RIGHT THEN HEAD DOWN THE STREET THEN TURN RIGHT ON THE T-JUNCTION AND HEAD STRAIGHT AND ON THE FIRST
STREET THEN TURN RIGHT AND THEN LEFT ON THE FIRST STREET TWO Q2) CHILD REN WILL BE PICKED UP AT 1820 SECTION 7, TURN RIGHT AND GO
LEFT AND THEN TURN RIGHT PICKING UP ONE (1) CHILD AT R371 SECTION 7. THEN TURN RIGHT HEADING STRAIGHT AND AT THE T-JUNCTION THEN
TURN LEFT MOVING ALONG THEN TURN RIGHT MOVING BACK TO NKOSI HADEBE STREET THEN TURN LEFT AT THE CORNER THEN TURN RIGHT HEAD STRAIGHT WILL BE STREET THEN TURN RIGHT INTO THE FIRST STREET TWO Q2) STREETS ON YOUR RIGHT THEN YOU TURN LEFT ON THE THIRD ONE, THEN YOU TURN LEFT AGAIN ON
THE FIRST STREET AND TURN RIGHT AGAIN AND THEN TURN LEFT INTO MZAMO STREET THEN TURN RIGHT INTO THE FIRST RIGHT THEN ARRIVE AT
A CROSS ROAD THEN TURN RIGHT THEN HEAD STRAIGHT TO PICK UP ONE (1) CHILD DE068 SECTION 5, THEN YOU HEAD STRAIGHT ON THE RIGHT THEN ARRIVE AT
A CROSS ROAD THEN TURN RIGHT THEN HEAD STRAIGHT TO PICK UP ONE (1) CHILD DE068 SECTION 5 THEN GHAT THEN TURN RIGHT ON THE SECOND
STREET. YOU WILL THEN PASS THE BEND AND PICK UP ONE (1) CHILD AT E7830 SECTION 5, THEN YOU HEAD STRAIGHT ON THE RIGHT THEN ARRIVE AT
REACH A T-JUNCTION THEN TURN RIGHT THEN HEAD STRAIGHT TO PICK UP



LGKZNG17-2019-JUL

REGION: ALL

Application Number: APP0113709 1)

Applicant: M JAICHAND 3) ID NO. 6801195206086

Association: INNERCITY CIRCLE MINIBUS ASSOCIATION

Gazette Number: LGKZNG17-2019-JUL 2)

4) Applicant Address: 600 EDEN HEIGHTS 4 MORRISON STREET DURBAN KWAZULU NATAL 4001

Existing Licence Holder Address: NOT APPLICABLE 6)

Existing Licence Holder: NOT APPLICABLE **ID NO.** NOT APPLICABLE 5)

Type of application: NEW OPERATING LICENCE 7)

Vehicle Type: MINIBUS TAXI 9)

Region: DURBAN CENTRAL 11)

Operating Licence Number: LGKZN1303000172 8)

1 X 9-16 (SEATED) + 0 (STANDING) 10)

12.1 2206LS206LS00053080 - DURBAN ALICE STREET AND MARKET TO DURBAN44 C&D POINT ROAD

FROM RANK NO. 44B, SOUTH SIDE OF ALICE STREET AND MARKET ROAD CORNER TO RANK NO. 44D IN POINT ROAD AT FISHER STREET OR TO RANK 44C INTO POINT ROAD AT SOUTHAMPTON STREET.

ALONG ALICE STREET, INTO OLD FORT ROAD, LEFT INTO NMR AVENUE OR STANGER STREET, RIGHT INTO SOMTSEU ROAD, RIGHT INTO BRICKHILL ROAD/PLAYFAIR ROAD, RIGHT INTO OLD FORT ROAD, LEFT INTO BRICKHILL ROAD, INTO POINT ROAD, INTO RANK44D ON POINT ROAD AT FISHER STREET OR PROCEED TO RANK 44C ONTO POINT ROAD AT SOUTHAMPTON STREET.

FROM RANK 44A, SOUTH SIDE OF LEOPOLD STREET BEFORE MARKET ROAD TO RANK 44D INTO POINT ROAD AT FISHER STREET OR TO RANK44C INTO POINT ROAD AT SOUTHAMPTON STREET

INTO MARKET ROAD, LEFT INTO WEST STREET, RIGHT INTO POINT ROAD INTO RANK44D ON POINT ROAD AT FISHER STREET OR PROCEED TO RANK 44C INTO POINT ROAD AT SOUTHAMPTON STREET.

INTO MARKET ROAD, LEFT INTO WEST STREET, LEFT INTO POINT ROAD, INTO BRICKHILL ROAD, RIGHT INTO SOMTSEU ROAD, RIGHT INTO BRICKHILL ROAD/PLAYFAIR ROAD, RIGHT INTO OLD FORT ROAD, LEFT INTO BRICKHILL ROAD, INTO POINT ROAD, INTO RANK44D ON POINT ROAD AT FISHER STREET OR PROCEED TO RANK 44C INTO POINT ROAD AT SOUTHAMPTON STREET.

12.2 2206LS2206LS00053081 - DURBAN RANK 44D POINT ROAD TO DURBAN RANKS 44A & 44B

FROM RANK 44D IN POINT ROAD AT FISHER STREET TO RANKS44A AND 44B, ALONG POINT ROAD, LEFT INTO PINE STREET, RIGHT INTO RUSSELL STREET, LEFT INTO LEOPOLD STREET, [TO RANK44A ON, LEOPOLD STREET]

INTO CANONGATE ROAD, RIGHT INTO WARWICK AVENUE, INTO CENTENARY ROAD, INTO MARKET ROAD, LEFT INTO ALICE STREET, TO RANK4B ON SOUTH EAST CORNER OF ALICE STREET AND MARKET ROAD.

ALONG POINT ROAD, INTO BRICKHILL ROAD, LEFT INTO SOMTSEU ROAD, LEFT INTO - STANGER STREET, INTO PRINCE ALFRED STREET, RIGHT INTO ORDINANCE ROAD INTO LEOPOLD STREET TO RANK 44A ON LEOPOLD STREET.

FROM SOMTSUE ROAD LEFT INTO NMR AVENUE INTO WALNUT ROAD RIGHT INTO ORDINANCE ROAD- INTO LEOPOLD STREET - TO RANK 44A ON LEOPOLD STREET NEAR BEREA STATION

LEOPOLD STREET, RIGHT INTO WARWICK AVENUE, INTO CENTENARY ROAD, "U" TURN BEFORE SYDENHAM ROAD BACK INTO CENTENARY ROAD, INTO MARKET ROAD, LEFT INTO ALICE STREET, TO RANK44B ON SOUTH EAST CORNER OF ALICE STREET AND MARKET ROAD.

FROM RANK 44C IN POINT ROAD AT SOUTHAMPTON STREET TO RANKS44A AND 44B.
ALONG POINT ROAD, INTO SHEPSTONE STREET, RIGHT INTO BELL STREET, LEFT INTO PRINCE STREET, INTO GILLESPIE STREET, LEFT INTO WEST
STREET - INTO FAREWELL STREET, RIGHT INTO SMITH STREET, RIGHT INTO WARWICK AVENUE.

RIGHT INTO POINT ROAD, INTO BRICKHILL ROAD, LEFT INTO SOMTSEU ROAD, LEFT INTO - STANGER STREET, INTO PRINCE ALFRED STREET.

NMR AVENUE INTO WALNUT ROAD- RIGHT INTO ORDINANCE ROAD, INTO LEOPOLD STREET - TO RANK 44A ON LEOPOLD STREET NEAR BEREA

ΩR

RIGHT INTO WARWICK AVENUE, INTO CENTENARY ROAD, TURN RIGHT BEFORE SYDENHAM ROAD. BACK INTO CENTENARY ROAD, INTO MARKET ROAD, LEFT INTO ALICE STREET, TO RANK44B ON SOUTH EAST CORNER OF ALICE STREET AND MARKET ROAD.

ALONG POINT ROAD, INTO SHEPSTONE STREET INTO MAZZEPA STREET, RIGHT WINDER STREET, LEFT INTO POINT ROAD, LEFT INTO PINE STREET, RIGHT INTO RUSSELL STREET, LEFT INTO LEOPOLD STREET TO RANK44A ON LEOPOLD STREET NEAR BEREA STATION -

RIGHT INTO WARWICK AVENUE, INTO CENTENARY ROAD, "U"TURN BEFORE SYDENHAM ROAD. BACK INTO CENTENARY ROAD, INTO MARKET ROAD, LEFT INTO ALICE STREET, TO RANK44B ON SOUTH EAST CORNER OF ALICE STREET AND MARKET ROAD. NB: PASSENGERS TO BE PICKED UP/DROPPED OFF ALONG THE ROUTE, ONLY AT TAXI STOPS PROVIDED



LGKZNG17-2019-JUL

1)	Application Number: APP0113725	2)	Gazette Number: LGKZNG17-2019-JUL
3)	Applicant: GN NKABINDE ID NO. 5405030584086 Association: ESIKHAWINI TAXI ASSOCIATION	4)	Applicant Address: P O BOX 2398 ESIKHAWINI 3887
5)	Existing Licence Holder: DM NKABINDE ID NO. 5307095510081	6)	Existing Licence Holder Address: DECEASED 3887
7)	Type of application: DECEASED TRANSFER AND NEW OPERATING LICENCE	8)	Operating Licence Number: LKNKZN0126047
9)	Vehicle Type: MINIBUS	10)	1 X 15 (SEATED) + 0 (STANDING)
11)	Region: UTHUNGULU		
12.1	2207YW2207W300050647 - ESIKHAWINI TO RICHARDSBAY		
	DEPART ESIKHAWINI TAXI RANK, TURN LEFT INTO MTHOMBONI ROAD, RIGHDOWN THE B10 (P106), PAST MADLANKALA, TURN RIGHT INTO R34 (JOHN ROINTO BULLION BOULEVARD, THEN TURN LEFT INTO TAXI CITY RANK RICHAF	OSS PAF	KWAY), TURN LEFT WEST CENTRAL ARTERIAL CARRY STRAIGHT
12.2	2207YW2207W300050648 - ESIKHAWINI TO RICHARDS BAY VIA ALTON		
	2. DEPART ESIKHAWINI RANK, LEFT INTO MTHOMBONI ROAD, RIGHT INTO MTHE B10 (P106), PAST MADLANKALA, TURN RIGHT INTO R34 (JOHN ROSS PA ROAD, OFF LOADING AT BUS STOP (MARINGIN), RETURN. STRAIGHT ACROSS ALUMINA ALLEE, OFF LOADING AT AMALGAMA DOLLAR DRIVE, TURN RIGHT AND LEFT INTO BULLION BOULEVARD AND TUROUTE.	RKWAY) ATED, EN	, TURN RIGHT INTO ALUMINA ÄLLEË,100 METRES AWAY FROM THE IGINE GARAGE, IKHWEZI DEPORT BELL, SHELL GARAGE, ZCBF,
12.3	2207YW2207XJ00050650 - ESIKHAWINI TO EMPANGENI RAIL		
	DEPART ESIKHAWINI RANK, TURN LEFT INTO MTHOMBONI ROAD, CARRY S R34 (JOHN ROSS PARKWAY), STRAIGHT INTO TANNER ROAD, OFF LOADING RANK, OFF LOADING THEN TURN INTO MAIN ROAD, TURN LEFT AND RIGHT STREET, THEN LEFT INTO LOT63 TAXI RANK, TURN RIGHT INTO NZ (NGOYA TO EMPANGNI CIRCLE, LEFT INTO TANNER ROAD, THEN RIGHT INTO B-RAN MAXWELL STREET, LEFT INTO LOT63, TAXI RANK EMPANGENI AND RETURN	GRANTH SRANTH X ROAD K, TURN	TUCKY, POST OFFICE, EMRICMOTORS AND TÜRN LEFT INTO B IAM HIGHWAY, BACK INTO 184, TURN RIGHT INTO MAXWELL S) STRAIGHT RIGHT INTO TANNER ROAD, TURN LEFT INTO 184, RIGHT INTO
12.4	2207YW2207XJ00050654 - ESIKHAWINI TO EMPANGENI LOT63		
	DEPART ESIKHAWINI RANK, TURN LEFT INTO MTHOMBONI ROAD, STRAIGH PARKWAY), STRAIGHT INTO MAIN ROAD, OFF LOADING AT SPEEDY, TURN L TOTAL GARAGE, TURN RIGHT INTO MAXWELL STREET, THEN LEFT INTO LO	EFT INT	O PRESIDENT SWART AVENUE, OFF LOADING AT CENTRAL PARK,
12.5	2207YW2207W300050655 - ESIKHAWINI (MPEMBENI) TO RICHARDS BAY		
	DEPART ESIKHAWINI TAXI RANK, TURN RIGHT INTO MTHOMBONI ROAD, CAI MPEMBENI (LEXON TEA ROOM), TURN BACK ALONG D87, STRAIGHT DOWN PARKWAY), TURN LEFT INTO WEST CENTRAL ARTERIAL, CARRY STRAIGHT ALONG THE SAME ROUTE.	THE B1	0 (P106), PAST MADLANKALA, TURN RIGHT INTO R34 (JOHN ROSS
12.6	2207YW2207XJ00050657 - ESIKHAWINI (PORT DUNFORD) TO EMPANGENI		
	DEPART ESIKHAWINI RANK TO PORT DUNFORD, ALONG 1537 TO KWAMOLI STRAIGHT TO MASONGO X ROADS, TURN LEFT INTO MDLEBE MPUMA, RIGHMADLANKAL, TURN LEFT INTO R34 (JOHN ROSS PARKWAY), TURN LEFT INTO MOTORS, LEFT INTO B-RANK, BACK INTO MAIN ROAD, LEFT AND RIGHT INTO INTO LOT 63 TAXI RANK EMPANGNI, AND RETURN ALONG THE SAME ROUTE	IT INTO O TANN O GRAN	MELONI (P106), CARRY STRAIGHT DOWNTHE B10 (P106), PAST ER ROAD, OFFLOADING AT KENTUCKY, POST OFFICE, EMRIC
12.7	2207YW21004R10050659 - ESIKHAWINI TO DURBAN		
	DEPART ESIKHAWINI RANK, CARRY STRAIGHT INTO DI567, TURN LEFT INTO ROAD, TURN LEFT INTO UMGENI ROAD, TURN RIGHT INTO LEOPOLD STREE STREET, OFF LOADING AT BEREA NEW MARKET DURBAN, RETURN ALONG	T, OFF I	OADING AT DURBAN STATION, CARRY STRAIGHT TO MARKET



LGKZNG17-2019-JUL

REGION: ALL

12.8

2207YW2207YW00050661 - 1.PASSENGERS MAY BE PICKED UP AND/OR SET DOWN ONLY AT DESIGNATED TAXI RANK OR TAXI STOP, WHICH SHALL EXCLUDE BUS STOPS.
2.ENTRY OR RANKING ON PRIVATE PROPERTY IS NOT PERMITTED WITHOUT WRITTEN PERMISSION OF THE LANDLORD, A COPY OF WHICH MUST BE

WRITTEN PERMISSION OF THE LANDLORD, A COPY OF WHICH MUST BE SUPPLIED TO THE BOARD.

3.WITHOUT HAVING ENTERED INTO AN AGREEMENT WITH OTHER OPERATORS ON A COMMON ROUTE, AS CONTEMPLATED BY SECTION88(2)(B) OF ACT 22 OF 2000, THE PICKING UP OR SETTING DOWN OF PASSENGERS ON SUCH ROUTE IS NOT PERMITTED. A COPY OF SUCH AGREEMENT MUST BE SUPPLIED TO THE BOARD.

4.AT RANKS, WHETHER ON – STREET OR OFF – STREET, ONLY THE TAXIS THAT CAN BE ACCOMODATED IN THE DEMARCATED AREA MAY OCCUPY THE RANK, EXCESS VEHICLES MUST HOLD ELSEWHERE AT DESIGNATED HOLDING AREAS.

5.RANK PERMITS OR LETTERS OF AUTHORITY MUST BE PRODUCED IN RESPECT OF ALL RANKS IN MINICIPAL AREAS.

RESPECT OF ALL RANKS IN MUNICIPAL AREAS, IN PARTICULAR MAJOR TOWNS AND CITIES AND IN PARTICULAR INTER-PROVINCIAL

TOWNS AND CITIES AND IN PARTICULAR INTER-PROVINCIAL DESTINATIONS.

6. THE ALLOCATION OF ANY ROUTE OR PORTION OF A ROUTE IS SUBJECT TO THE CONDITION THAT IT HAS BEEN APPROVED AND ALLOCATED IN GOOD FAITH AND THAT SUCH ROUTE WILL BE INVALID SHOULD IT TRANSPIRE THAT THE ROUTE OR PORTION THEREOF WILL, OR HAS CAUSED CONFLICT DUE TO IT HAVING BEEN APPROVED BASED ON INCORRECT OR FALSE INFORMATION SUPPLIED TO THE BOARD OR AS A RESULT OF AN ERROR. IN SUCH INSTANCE THE OPERATING LICENCE MUST BE RETURNED TO THE BOARD FOR CORRECTION.

7. THE VEHICLE MUST BE COVERED BY MOTOR VEHICLE INSURANCE AS WELL AS PERSONAL LIABILITY INSURANCE



NO PICKING OF PASSENGERS ALONG THE WAY

OUTBOUND:

GAZETTE

LGKZNG17-2019-JUL

REGION: ALL

Application Number: APP0113741 Gazette Number: LGKZNG17-2019-JUL 1) 2) 3) Applicant: PN KANYILE 4) Applicant Address: ID NO. 4907135635086 58 BRIGE ROAD Association: BEREA LONG DISTANCE T.O.A SEA VIEW DURBAN KWA-ZULU NATAL **Existing Licence Holder:** NOT APPLICABLE **ID NO.** NOT APPLICABLE Existing Licence Holder Address: NOT APPLICABLE 5) 6) Type of application: NEW OPERATING LICENCE Operating Licence Number: LGKZN1303000067 7) 8) Vehicle Type: MINIBUS 1 X 15 (SEATED) + 0 (STANDING) 10) 9) 11) Region: DURBAN CENTRAL 12.1 2206LS2206LS00053292 - DURBAN TO MOUNT AYLIFF FROM APPROVED TAXI RANK IN BROOK STREET (THEATRE LANE), RIGHT INTO WEST STREET, RIGHT INTO BROAD STREET, RIGHT INTO SMITH STREET, LEFT INTO M4 / SOUTHERN FREEWAY, LEFT INTO N2, JOIN R56, TURN RIGHT TO WIMPY AND BACK TO JOIN N2, PROCEED TO MOUNT AYLIFF. NO PICKING UP OF PASSENGERS ALONG THE WAY FROM APPROVED TAXI RANK IN MOUNT AYLIFF, JOIN 12 TOWARDS WIMPY, JOIN 1536 AND INTO N2, JOINING SOUTHERN FREEWAY (M4) AND PROCEED TO APPROVED TAXI RANK IN BROOK STREET (THEATRE LANE), DIRECT AND RETURN 21004R320AEU10053299 - DURBAN TO EAST LONDON 12.2 FROM APPROVED TAXI RANK IN BROOK STREET, LEFT INTO THEATRE LANE, RIGHT INTO WEST STREET, RIGHT INTO BROAD STREET, RIGHT INTO SMITH STREET, LEFT INTO M4 / SOUTHERN FREEWAY, LEFT INTO M2, JOIN R56, TURN RIGHT TO WIMPY AND JOIN N2, PASSING MT. AYLIFF, MT. FRERE, QUMBU, TSOLO JUNCTION INTO MTATA, IDUTYWA, BUTTERWORTH, EAST LONDON. NO PICKING UP OF PASSENGERS ALONG THE WAY OUTBOUND FROM APPROVED TAXI RANK IN EAST LONDON, PASSING TOWARDS BUTTERWORTH, IDUTYWA INTO MTATA, INTO MT. FRERE, INTO AYLIFF AND JOIN N2 TOWARDS WIMPY, JOIN F66 AND INTO N2 JOINING SOUTHERN FREEWAY (M4) AND PROCEED TO APPROVED TAXI RANK IN THEATRE LANE, DIRECT 2206LS32001H10053301 - DURBAN TO PORT FLIZABETH 12.3 FROM APPROVED TAXI RANK IN BROOK STREET, LEFT INTO THEATRE LANE, RIGHT INTO WEST STREET, RIGHT INTO BROAD STREET, RIGHT INTO SMITH STREET, LEFT INTO M4 / SOUTHERN FREEWAY, LEFT INTO M2, TURN LEFT JOIN R56, TURN RIGHT TO WIMPY AND JOIN N2, PROCEED TO MT. AYLIFF, MT. FRERE, QUMBU, TSOLO JUNCTION INTO MTATA, IDUTYWA, BUTTERWORTH, EAST LONDON INTO PORT ELIZABETH FROM APPROVED TAXI RANK IN PORT ELIZABETH, INTO EAST LONDON, INTO BUTTERWORTH, IDUTYWA, PROCEED TO MT. FRERE, INTO MT. AYLIFF AND JOIN N2, TOWARDS WIMPY, JOIN F66 AND INTO N2 JOINING SOUTHERN FREEWAY (M4) AND PROCEED TO APPROVED TAXI RANK IN THEATRE LANE, DIRECT AND RETURN 12.4 2206LS7201BZ10053303 - DURBAN TO BLOEMFONTEIN INBOUND FROM APPROVED TAXI RANK IN BROOK STREET (THEATRE LANE), RIGHT INTO WEST STREET, RIGHT INTO BROAD STREET, RIGHT INTO SMITH STREET, LEFT INTO M4 / SOUTHERN FREEWAY, LEFT INTO N2, JOIN R56, TURN RIGHT TO WIMPY, JOIN N2, PASSING MT. AYLIFF, MT. FRERE, QUMBU, TSOLO JUNCTION, MTATA, JOIN R61 TO ENGCOBO VIA COFIMUABA, JOIN N6, QUEENSTOWN INTO BLOEMFONTEIN OUTROUND FROM APPROVED TAXI RANK IN BLOEMFONTEIN, INTO QUEENSTOWN, JOIN N8, THEN JOIN R61, INTO MTATA, INTO MT. FRERE, PROCEED TO MT. AYLIFF AND JOIN N2, TOWARDS WIMPY, JOIN R66 AND INTO N2 JOINING SOUTHERN FREEWAY (M4) AND PROCEED TO APPROVED TAXI RANK IN BROOK STREET (THEATRE LANE), DIRECT AND RETURN 12.5 2206LS22024E10053285 - DURBAN TO KOKSTAD INSOUND.
FROM APPROVED TAXI RANK IN BROOK STREET (THEATRE LANE), RIGHT INTO WEST STREET, RIGHT INTO BROAD STREET, RIGHT INTO SMITH STREET, LEFT INTO M4 / JOINING SOUTHERN FREEWAY, LEFT INTO N2, JOIN R56 INTO HOPE STREET, TURN RIGHT INTO DOWER STREET, KOKSTAD TAXI RANK NO PICKING OF PASSENGERS ALONG THE WAY OUTROUND: TO APPROVED TAXI RANK IN KOKSTAD, INTO DOWER STREET, INTO HOPE STREET (R66), JOIN N2, INTO SOUTHERN FREEWAY (M4) AND PROCEED TO APPROVED TAXI RANK AT BROOK STREET (THEATRE LANE), DIRECT AND RETURN. 12.6 2206LS22019O10053288 - DURBAN TO MATATIELE INROLIND FROM APPROVED TAXI RANK IN BROOK STREET, LEFT INTO THEATRE LANE, RIGHT INTO WEST STREET, RIGHT INTO BROAD STREET, RIGHT INTO VICTORIA EMBANKMENT, LEFT M4, LEFT INTO N2 AGAIN JOINING R56, RIGHT TO WIMPY, PROCEED TO KOKSTAD (HOPE STREET), LEFT INTO MATATIELE TAXI RANK.

FROM APPROVED TAXI RANK IN MATATIELE, PROCEED TO KOKSTAD (HOPE STREET), PROCEED TOWARDS WIMPY, JOIN 66 AND INTO N2 JOINING SOUTHERN FREEWAY (M4) AND PROCEED TO APPROVED TAXI RANK AT THEATRE LANE, DIRECT AND RETURN.



LGKZNG17-2019-JUL

REGION: ALL

12.7 2206LS2206LS00053291 - DURBAN TO MOUNT FRERE

INBOUND: FROM APPROVED TAXI RANK IN BROOK STREET (THEATRE LANE), RIGHT INTO WEST STREET, RIGHT INTO BROAD STREET, RIGHT INTO SMITH STREET, LEFT INTO M4 / SOUTHERN FREEWAY, LEFT INTO №, JOIN R56, TURN RIGHT TO WIMPY AND JOIN №, PROCEED TO MOUNT FRERE.

FROM APPROVED TAXI RANK IN MOUNT FRERE, JOIN Nº TOWARDS WIMPY, JOIN F66 AND INTO Nº2, JOINING SOUTHERN FREEWAY (M4) AND PROCEED TO APPROVED TAXI RANK IN BROOK STREET (THEATRE LANE), DIRECT AND RETURN.

12.8 2206LS3202OR10053296 - DURBAN TO BUTTERWORTH

INBOUND

INDUVIDIO.

FROM APPROVED TAXI RANK IN BROOK STREET (THEATRE LANE), RIGHT INTO WEST STREET, RIGHT INTO BROAD STREET, RIGHT INTO SMITH STREET, LEFT INTO M4 / SOUTHERN FREEWAY, LEFT INTO M2, JOIN R56, TURN RIGHT TO WIMPY, JOIN N2, PASSING MT. AYLIFF, MR. FRERE, QUMBU, TSOLO JUNCTION INTO MTATA, IDUTYWA, BUTTERWORTH.

NO PICKING OF PASSENGERS ALONG THE WAY

OUTBOUND:

DO IDUONID.
FROM APPROVED TAXI RANK IN BUTTERWORTH, INTO INDUTYWA, INTO MT. FRERE, INTO MT. AYLIFF, JOIN & TOWARDS WIMPY, JOIN & 6 AND INTO N2 JOINING SOUTHERN FREEWAY (M4) AND PROCEED TO APPROVED TAXI RANK IN BROOK STREET (THEATRE LANE), DIRECT AND RETURN.

12.9 2206LS2206LS00053297 - DURBAN TO KING WILLIAMSTOWN

INBOUND

INDUME.

RECORD THE STREET, RIGHT INTO THEATRE LANE, RIGHT INTO WEST STREET, RIGHT INTO BROAD STREET, RIGHT INTO SMITH STREET, RIGHT INTO SMITH STREET, LEFT INTO M4 / SOUTHERN FREEWAY, LEFT INTO N2, TURN RIGHT TO WIMPY, INTO N2, PROCEED TO MT. AYLIFF, MT. FRERE, QUMBU, TSOLO JUNCTION INTO MTATA, IDUTYWA, BUTTERWORTH, TURN RIGHT TO KOMGA, INTO KING WILLIAMSTOWN.

NO PICKING OF PASSENGERS ALONG THE WAY

FROM APPROVED TAXI RANK IN KING WILLIAMSTOWN, INTO KOMGA, INTO BUTTERWORTH, IDUTYWA, PROCEED TO MT. FRERE, AND INTO MT. AYLIFF JOIN N2, TOWARDS WIMPY, JOIN R56 AND INTO N2 JOINING SOUTHERN FREEWAY (M4) AND PROCEED TO APPROVED TAXI RANK IN THEATRE LANE, DIRECT AND RETURN.

12.10 2206LS32030P10053305 - DURBAN TO QUMBU

FROM BEREA RANK, JOIN WEST STREET, TURN TO BROAD STREET, SMITH STREET, TURN RIGHT JOIN SOUTH COAST 12, STRAIGHT TO PORT SHEPSTONE FREEWAY, JOIN KOKSTAD ROAD, TURN LEFT MOUNT AYLIFF, MOUNT FRERE AND ENTER QUMBU TAXI RANK AND RETURN (DROP OFF ONLY).

12.11 2206LS3202US10053283 - DURBAN TO UMTATA

INBOUND

FROM APPROVED TAXI RANK IN BROOK STREET (THEATRE LANE), RIGHT INTO WEST STREET, RIGHT INTO BROAD STREET, RIGHT INTO SMITH STREET, LEFT INTO M4, JOINING SOUTHERN FREEWAY, LEFT INTO M2, JOIN R56, TURN RIGHT TO WIMPY AND JOIN M2, PASSING MOUNT AYLIFF, MOUNT FRERE, QUMBU, TSOLO JUNCTION INTO BRIDGE ROAD UMTATA.

NO PICKING OF PASSENGERS ALONG THE WAY..

FROM APPROVED TAXI RANK IN UMTATA. JOIN № INTO PORT SHEPSTONE AND JOIN № INTO DURBAN JOINING SOUTHERN FREEWAY (M4) AND PROCEED TO APPROVED TAXI RANK AT BROOK STREET (THEATRE LANE), DIRECT AND RETURN.

12.12 2206LS2206LS00053294 - FROM DURBAN TO MOUNT ELETCHER

INBOUND: FROM APPROVED TAXI RANK IN BROOK STREET (THEATRE LANE), RIGHT INTO WEST STREET, LEFT INTO RUSSELL STREET, LEFT JOIN **8** (PIETERMARITZBURG FREEWAY), JOIN **75**6, RICHMOND PASS IXOPO, UMZIMKULU, RIGHT TO WIMPY INTO KOKSTAD, CEDARVILLE MATATIELE INTO

NO PICKING UP OF PASSENGERS ALONG THE WAY

OUTBOUND: FROM APPROVED TAXI RANK IN MOUNT FLETCHER, INTO MATATIELE, INTO CEDARVILLE, INTO UMZIMKULU, INTO IXOPO TOWARDS RICHMOND, JOIN R56 AND INTO N3, INTO RUSSELL STREET AND PROCEED TOWARDS APPROVED TAXI RANK IN THEATRE LANE, DIRECT AND RETURN

12.13 2206LS2206LS00053313 - DURBAN TO TSOLO.

FROM BEREA RANK, JOIN WEST STREET TURN TO BROAD STREET, SMITH STREET TURN RIGHT , JOIN SOUTH COAST N2, STRAIGHT TO PORT SHEPSTONE FREEWAY, JOIN KOKSTAD ROAD, TURN LEFT PASS MOUNT ALYIFF, MOUNT FRERE, QUMBU AND ENTER TSOLO AND RETURN (DROP OFF



LGKZNG17-2019-JUL

REGION: ALL

Application Number: APP0113742 1)

Applicant: MC KHANYILE 3) ID NO. 8001055345086

Association: CATOR-MANOR TAXI ASSOCIATION

Gazette Number: LGKZNG17-2019-JUL 2)

4) Applicant Address: HOUSE NO1606 39 BUCKINGHAM ROAD MAYVILLE **BONELLA**

4091

Existing Licence Holder: NR KHANYILE ID NO. 7312256407083

Existing Licence Holder Address: 1158 DUNBER RD 6)

21 STREET WARD 29, CATOR MANOR DURBAN, KWA ZULU NATAL KWA-ZULU NATAL

4031

Type of application: DECEASED TRANSFER AND NEW OPERATING 7)

5)

Operating Licence Number: LKNKZN0117857 8)

Vehicle Type: MINIBUS TAXI 9)

1 X 9-16 (SEATED) + 0 (STANDING) 10)

Region: DURBAN CENTRAL 11)

12.1 239GUT20018400047779 - PUTNEY PLACE (ENSIMBINI) TO DURBAN TAXI RANK

ENSIMBINI (PUTNEY PLACE) TO DURBAN (VICTORIA STREET TAXI STOP)

FROM THE STARTING POINT AT THE INTERSECTION OF NUBIAN AVENUE AND PUTNEY PLACE/STAFFORD CRESCENT, ALONG NUBIAN AVENUE, LEFT INTO BORQUIGH ROAD, LEFT INTO DUNBAR ROAD, RIGHT INTO WIGGINS ROAD, LEFT INTO BELLAIR ROAD, RIGHT INTO JAN SMUTS HIGHWAY LEFT INTO BRICKFIELD ROAD, LEFT INTO RANDLES ROAD, LEFT INTO AN ON-RAMP TO THE WESTERN FREEWAY (NS)EASTBOUND, ALONG THE NS, LEFT INTO AN OFF-RAMP TO BEREA ROAD NORTH, RIGHT INTO BOTANIC GARDENS ROAD, LEFT INTO BEREA ROAD SOUTH, INTO BEREA ROAD INTO WEST STREET, LEFT INTO FIELD STREET, LEFT INTO QUEENS STREET, RIGHT INTO VICTORIA STREET TO THE END POINT OF VICTORIA STREET OPPOSITE SOLDIER'S WAY BUS RANK.

FROM THE STARTING POINT AT THE INTERSECTION OF NUBIAN AVENUE AND PUTNEY PLACE/STAFFORD CRESCENT, ALONG NUBIAN AVENUE, RIGHT INTO BOROUGH ROAD, RIGHT INTO DUNBAR ROAD, LEFT INTO BOOTH ROAD, INTO FRANCOIS ROAD, LEFT INTO UMBILO ROAD (RIGHT INTO BEREA ROAD INTO WEST STREET OR INTO GALE STREET, RIGHT INTO MOORE ROAD, LEFT INTO WARWICK AVENUE (ALONG WARWICK AVENUE, LEFT INTO CANONGATE ROAD AND PROCEED TO CANONGATE SOUTH TAXI RANK) OR RIGHT INTO WEST STREET) LEFT INTO FIELD STREET, LEFT INTO QUEEN STREET, RIGHT INTO VICTORIA STREET TO THE END POINT ON VICTORIA STREET OPPOSITE SOLDIER'S WAY BUS RANK. INWARD JOURNEY - FROM ENSIMBINI (PUTNEY PLACE) TO DURBAN (CANONGATE SOUTH TAXI RANK) FROM THE STARTING POINT AT THE INTERSECTION OF NUBIAN AVENUE AND PUTNEY PLACE/STAFFORD CRESCENT, ALONG NUBIAN AVENUE, LEFT INTO BOROUGH ROAD, LEFT INTO DUNBAR ROAD, RIGHT INTO WIGGINS ROAD, LEFT INTO AN ON-RAMP TO THE WESTERN FREEWAY (NS), EASTBOUND, ALONG THE NS, LEFT INTO AN OFF-RAMP TO BEREA ROAD NORTH, INTO OLD DUTCH ROAD, RIGHT INTO MARKET ROAD, RIGHT INTO LEOPOLD STREET, INTO CANONGATE ROAD AND PROCEED TO THE END POINT AT CANONGATE ROAD SOUTH TAXI RANK CANONGATE ROAD SOUTH TAXI RANK

RESTRICTED FROM PICKING UP ALONG BEREA ROAD SOUTH AND WEST STREET.

RETURN

FROM CANONGATE SOUTH TAXI RANK (DURBAN) TO: ENSIMBINI (PUTNEY PL.) INTO CANONGATE ROAD, INTO THE WESTERN FREEWAY, (\$\mathbb{B}\), WESTBOUND LEFT INTO AN OFF-RAMP TO BRICKFIELD ROAD, LEFT INTO BRICKFIELD ROAD, RIGHT INTO JAN SMUTS HIGHWAY, LEFT INTO BELLAIR ROAD, RIGHT INTO WIGGINS ROAD, LEFT INTO DUNBAR ROAD, RIGHT INTO BOROUGH ROAD, RIGHT INTO NUBIAN AVENUE AND PROCEED TO THE END POINT AT THE INTERSECTION OF NUBIAN AVENUE AND PUTNEY PLACE AND STAFFORD CRESCENT. RETURN JOURNEY - FROM VICTORIA STREET TAXI STOP TO STARTING POINT: ENSIMB

2)

4)



GAZETTE

LGKZNG17-2019-JUL

REGION: ALL

Gazette Number: LGKZNG17-2019-JUL

Application Number: APP0113749 1) Applicant: AD KHAWULA 3) ID NO. 5211290689080

20 PIGEON DRIVE Association: MTWALUME TAXI ASSOCIATION YELLOW WOOD PARK **DURBAN**

4004

Existing Licence Holder: VN KHAWULA 5)

ID NO. 8107145470089

Existing Licence Holder Address: 6)

P O BOX 721 HIBBERDENE HIBBERDENE KWA-ZULU NATAL 4220

Applicant Address:

Type of application: DECEASED TRANSFER AND NEW OPERATING 7)

LICENCE

Operating Licence Number: LKNKZN0124999

Vehicle Type: MINIBUS TAXI

Region: UGU-OGWINI 11)

1 X 9-16 (SEATED) + 0 (STANDING) 10)

2206LS22067A10047684 - MTWALUME TO PORT SHEPSTONE 12.1

1.2 FROM MTWALUME TAXI RANK, ALONG OLD MAIN ROAD PORT SHEPSTONE AND HIBBERDENE TURN LEFT INTO HIBBERDENE SPAR TAXI RANK DROP AND PICK UP THEN TURN LEFT INTO PORT SHEPSTONE OLD MAIN ROAD ALONG RIGHT TURN INTO BAISLY STREET RIGHT TURN INTO CONNOR STREET ALONG LEFT TURN INTO REYNOLD STREET ALONG LEFT TURN INTO NELSON MANDELA AVENUE ALONG RIGHT TURN INTO PORT SHEPSTONI

ALONG OLD MAIN ROAD, RIGHT TURN INTO ANGLICAN CHURCH ROAD ALONG LEFT TURN INTO NELSON MANDELA AVENUE ALONG RIGHT TURN INTO PORT SHEPSTONE TAXI RANK OR ALONG MARBURGH ROAD INTO FACTORIES DROP AND PICK BACK INTO PORT SHEPSTONETAXI RANK.

12.2 2206LS22066V10047685 - MTWALUME TO UMZINTO

> FROM MTWALUME ALONG OLD MAIN ROAD UMZINTO RIGHT TURN INTO MTWALUME STATION NO79,LEFT TURN INTO N2 FREEWAY LEFT TURN INTO IFAFA BEACH NO.84 DROP AND PICK UP BACK TO N2 FREEWAY ALONG LEFT TURN INTO PARK RYNIE UMZINTO1.04 ALONG WEST OF PARK RYNIE TO UMZINTO, RIGHT TURN INTO UMZINTO ALONG LEFT TURN INTO UMZINTO TAXI RANK.

FROM MTWALUME TAXI RANK LEFT TURN INTO UMZINTO OLD MAIN ROAD ALONG LEFT TURN INTO ESPERANZA MAIN ROAD TO UMZINTO ALONG RIGHT INTO UMZINTO MAIN ROAD ALONG RIGHT TURN INTO UMZINTO TAXI RANK OR RIGHT TURN INTO PARK RYNIE OLD MAIN ROAD ALONG SCOTTBURGH HOSPITAL RIGHT TURN INTO SCOTTBURGH TAXI RANK DROP OFF OR ALONG PENNINGTON DROP OFF RENISHAW STATION BACK TO UMZINTO TAXI RANK.

ALONG MAIN ROAD UMZINTO LEFT TURN INTO PARK RYNIE ROAD RIGHT TURN INTO NE FREEWAY ALONG LEFT TURN INTO IFAFA BEACH84 DROP BACK INTO N2 FREEWAY LEFT TURN INTO UMZUMBE RIGHT TURN ALONG MTWALUME79 LEFT TURN INTO PORT SHEPSTONE OLD MAIN ROAD ALONG RIGHT TURN INTO MTWALUME TAXI RANK.

RETURN FROM UMZINTO TAXI RANK ALONG MAIN ROAD RIGHT TURN INTO HIBBERDENE OLD MAIN ROAD ALONG RIGHT TURNS MTWALUME TAXI

12.3 22064C22063V00047687 - MTWALUME TO HIBBERDENE

> ALONG MTWALUME TAXI RANK TO HIBBERDENE LEFT TURN INTO UMZINTO OLD MAIN ROAD, RIGHT TURN INTO MTWALUME STATION 9 RIGHT TURN INTO N2 FREEWAY ALONG LEFT TURN INTO HIBBERDENE SPAR TAXI RANK.

12.4 22064C22063U00047688 - 1.7 FROM MTWALUME TAXI RANK TO UMZUMBE

> ALONG ISIPOFU ROAD P73 ALONG LEFT TURN INTO PEAKSTONE D895, ALONG LEFT TURN MSWILILI D946, ALONG RETURN FROM KWAHLONGWA STORE PICK AND DROP BACK TO MORRISONS CLINIC TAXI RANK 1994 LEFT TURN INTO ETSHENI 1950 PICK AND DROP ALONG KWAHLONGWA TRIBAL AUTHORITY TO HIBBERDENE

-UK-ALONG KWAHLONGWA TRIBAL AUTHORITY ROAD RIGHT TURN INTO PORT SHEPSTONE OLD MAIN ROAD RIGHT TURN INTO BAISLY STREET ALONG LEFT TURN INTO CONNOR STREET ALONG RIGHT TURN TO REYNOLD STREET ALONG LEFT TURN TO PORT SHEPSTONE TAXI RANK.

USE THE SAME ROUTES AS ABOVE. ALL LOCAL ROUTES DROP AND PICK UPS.

22064C21004R10049099 - MTWALUME TO DURBAN METRO 12.5

FROM MTWALUME TAXI RANK, TURTON, ALONG ISIPOFU ROAD UP TO THE № ALONG THE №, INTO M4 (ALBERT LUTHULI FREEWAY), LEFT INTO MOORE ROAD OFF-RAMP, RIGHT INTO WARWICK AVENUE, LEFT INTO ETNA LANE AND PROCEED TO AN APPROVED TAXI RANK AT THE CORNER OF CANONGATE ROAD AND WARWICK AVENUE AND RETURN AS PERI.1.

FROM AN APPROVED TAXI RANK AT THE CORNER OF WARWICK AVENUE AND CAONGATE ROAD, LEFT INTO WARWICK AVENUE, RIGHT INTO ALICE STREET, RIGHT INTO MARKET ROAD, LEFT INTO MOORE ROAD, INTO M4 (ALBERT LUTHULI FREEWAY) ALONG THE M4, INTO THE M2 AND PROCEED AS DESCRIBED IN 1, TO THE MTWALUME TAXI RANK.



LGKZNG17-2019-JUL

REGION: ALL

12.6 22064C2100HE00049100 - MTWALUME TO PORT SHEPSTONE

FROM MTWALUME TAXI RANK, ALONG ISIPOFU ROAD TO OLD MAIN ROAD (PORT SHEPSTONE AND HIBBERDENE) LEFT INTO HIBBERDENE SPAR TAXI RANK (DROP AND PICK UP) LEFT INTO PORT SHEPSTONE OLD MAIN ROAD, TURN RIGHT INTO BAISLY STREET, RIGHT INTO CONNOR STREET, LEFT INTO REYNOLD STREET, LEFT INTO NELSON MANDELA AVENUE, RIGHT INTO PORT SHEPSTONE TAXI RANK.

ALONG MAIN ROAD, RIGHT INTO ANGLICAN CHURCH ROAD, LEET INTO NELSON MANDELA AVENUE, RIGHT INTO PORT SHEPSTONE TAXI RANK

OR ALONG MARBURGH ROAD INTO INDUSTRIAL AREA, DROP AND PICK AND RETURN INTO PORT SHEPSTONE TAXI RANK ALONG THE SAME ROUTE.

ALONG NELSON MANDELA AVENUE RIGHT INTO REYNOLD STREET, LEFT INTO ACKEN STREET LEFT INTO DURBAN OLD MAIN ROAD TO HIBBERDENE AND INTO ISIPOFU OLD MAIN ROAD TO UMZUMBE MAGESTERIAL DISTRICT COURT AT TURTON INTO MTWALUME TAXI RANK.

LEFT INTO ISIPOFU ROAD TO MABHELENI SHAYA MOYA TAXI RANK, DROP AND PICK UP, AND RETURN TO MTWALUME TAXI RANK.

FROM MTWALUME TAXI RANK ALONG KWAHLONGWA TRIBAL AUTHORITY ROAD, RIGHT INTO PORT SHEPSTONE OLD MAIN ROAD, RIGHT INTO BAISLY STREET, LEFT INTO CONNOR STREET ALONG RIGHT INTO REYNOLD STREET INTO PORT SHEPSTONE TAXI RANK AND RETURN ALONG SAME ROUTE

12.7 22064C22066V10049101 - MTWALUME TO UMZINTO

> FROM MTWALUME TAXI RANK ALONG ISIPOFU OLD MAIN ROAD TO UMZINTO, RIGHT INTO MTWALUME STATION, NO79, LEFT INTO N2 FREEWAY, LEFT INTO IFAFA BEACH, NO R84 (DROP AND PICK UP) AND RETURN TO ME FREEWAY, ALONG ME, LEFT INTO PARK RYNIE AND PROCEED TO UMZINTO ALONG R104 WEST, RIGHT INTO UMZINTO AND PROCEED TO UMZINTO TAXI RANK.
>
> OR

FROM MTWALUME TAXI RANK LEFT INTO AND ALONG UMZINTO OLD MAIN ROAD, LEFT INTO ESPERANZA MAIN ROAD TO UMZINTO, RIGHT INTO UMZINTO MAIN ROAD AND PROCEED RIGHT INTO UMZINTO TAXI RANK.

RIGHT INTO PARK RYNIE OLD MAIN ROAD AND PROCEED TO SCOTTBURGH HOSPITAL, RIGHT TURN INTO SCOTTBURGH TAXI RANK, DROP OFF, AND PROCEED ALONG THE SAME ROUTE TO UMZINTO.

RETURN JOURNEY:

ALONG MAIN ROAD, R104 FROM UMZINTO, LEFT INTO PARK RYNIE ROAD RIGHT INTO Nº FREEWAY, LEFT INTO IFAFA BEACH, R84 DROP AND RETURN INTO Nº FREEWAY, LEFT INTO UMZUMBE RIGHT TURN ALONG MTWALUME WEST SIDE OF MTWALUME R9 LEFT INTO PORT SHESPTONE OLD MAIN ROAD ALONG ISIPOFU ROAD, RIGHT INTO MTWALUME TAXI RANK.

FROM UMZINTO TAXI RANK ALONG MAIN ROAD RIGHT TURN INTO HIBBERDENE OLD MAIN RIGHT INTO MTWALUME TAXI RANK.



LGKZNG17-2019-JUL

1)	Application Number: APP0113755	2)	Gazette Number: LGKZNG17-2019-JUL
3)	Applicant: GS KUNENE ID NO. 6604125320088	4)	Applicant Address: J1734 UMLAZI
	Association: M.N.R (UMLAZI WEST) TAXI ASSOCIATION		SGQOKO
			ROAD 4066
5)	Existing Licence Holder: NOT APPLICABLE	6)	Existing Licence Holder Address:
′	ID NO. NOT APPLICABLE	•	NOT APPLICABLE
7)	Type of application: NEW OPERATING LICENCE	8)	Operating Licence Number: LGKZN1203000325
9)	Vehicle Type: MINIBUS	10)	1 X 15 (SEATED) + 0 (STANDING)
11)	Region: NINGIZMU 2		
12.1	2202IR2202IR00049126 - FROM THE CORNER OF NGQWELE ROAD AND UKH NO.1103, LEFT INTO ROAD NO.1204 AND PROCEED TO EZINDONGENI.	OZI ROA	D (UMLAZI STATION), ALONG NGQWELE ROAD, INTO ROAD
12.2	2202IR2202IR00049128 - FROM CORNER OF NGQWELE ROAD AND UKHOZI F MANGOSUTHU HIGHWAY, RIGHT INTO ROAD NO.1204, LEFT INTO ROAD NO. MANGOSUTHU HIGHWAY AND PROCEED TO EZINDONGENI.		
12.3	2202IR2202IR00049129 - FROM THE CORNER OF NGQWELE ROAD AND UKHI NO.1103, RIGHT INTO MABHUDU ROAD, LEFT INTO MQANGALA ROAD, RIGHT INTO MQANGALA ROAD, RIGHT INTO MAPHITHA ROAD, AND RETURN ALON ROAD, RIGHT INTO ROAD NO.1103, LEFT INTO ROAD NO.1204 AND PROCEE	T INTO M 3 MAPHU	IAPHUTHA ROAD, AND RETURN ALONG MAPHITHA ROAD, LEFT JTHA ROAD, LEFT INTO MQANGALA ROAD, RIGHT INTO MABHUDA
12.4	2202IR2202IR00049518 - CHARTER SERVICE FROM APPROVED TAXI RANK IN UMLAZI (M.N.R. UMLAZI WEST) TO POINTS SETTING DOWN OF PASSENGERS EN ROUTE.	WITHIN 1	THE PROVINCE OF KWAZULU-NATAL ONLY. NO PICKING UP OR
12.5	2202IR2202IR00049123 - 2. FROM CORNER NGQWELE ROAD AND UKHOZI RC HIGHWAY, AND PROCEED TO CORNER OF ROAD 1202 AND MANGOSUTHU H		
12.6	2202IR2202IR00049124 - FROM THE CORNER OF NGQWELE ROAD AND UKH MANGOSUTHU HIGHWAY, LEFT INTO JOSIAH DLAMINI ROAD, INTO ROAD NO PROCEED TO EZINDONGENI.		
12.7	2202IR2202IR00049125 - FROM THE CORNER OF NGQWELE ROAD AND UKHI MANGOSUTHU HIGHWAY, LEFT INTO JOSIAH DLAMINI ROAD, RIGHT INTO M ROAD, LEFT INTO SCQALABA AVENUE, RIGHT INTO MPEVU ROAD, RIGHT IN HIGHWAY AND PROCEED EZINDONGENI.	PEVU RO	DAD, LEFT INTOROAD NO.108075 AND RETURN, LEFT INTO MPEVU
12.8	2202IR2202IR00049127 - FROM THE CORNER OF NGQWELE ROAD AND UKH MANGOSUTHU HIGHWAY, RIGHT INTO ROAD NO.1403, INTO ROAD NO.1203,		
12.9	2202IR2202IR00049130 - FROM CORNER OF NGQWELE ROAD AND UKHOZI F MNAGOSUTHU HIGHWAY, LEFT INTO ROAD NO. 403, RIGHT INTO VENI YENI MANGOSUTHU HIGHWAY.		
12.10	2202IR2202IR00049131 - FROM ALL THE ROUTES (1-) ABOVE INTO MANGOSL	JTHU HIC	SHWAY THEN:
	(A) EMAWELENI LEFT INTO ROAD NO. 2003 AND PROCEED TO EMALWENI AND RETURN TO U	JMLAZI S	STATION ALONG ANY OF THE ROUTES ABOVE.
	(B) UMSHIYENI HOSPITAL LEFT INTO ROAD LEADING TO EMSHIYENI HOSPITAL DROPPING OFF AND P THE ROUTES.	ICKING (UP PASSENGERS AND RETURN TO UMLAZI STATION ALONG ANY O
	(C) EZIMBUZINI TAXI RANK: RIGHT INTO VENI YENI ROAD, INTO ROAD NO 12, INTO OLD SOUTH COAST F ALONG OLD SOUTH COAST ROAD, INTO ROAD NO 12 AND PROCEED TO EZI		
	RETURN: FROM EZIMBUZINI TAXI RANK, INTO ROAD NO 12 INTO VENI YENI, MANGOSI	JTHU HIG	GHWAY AND PROCEED ALONG ANY ROUTES (1-9) ABOVE
12.11	2202IR2206RK00049134 - UMLAZI TO PINETOWN.		
	11.1- VIA NEW GERMANY.		
	MANGOSUTHU HIGHWAY, Nº FREEWAY, Nº (WESTERN FREEWAY), M¹3, LEF OLD MAIN ROAD, RIGHT INTO ESKIM ROAD, LEFT INTO SHEPSTONE ROAD, TO TAXI RANK.		
	11.2- OLD MAIN ROAD.		
	MANGOSUTHU HIGHWAY, Nº FREEWAY, Nº WESTERN FREEWAY, M¹3 LEFT I OLD MAIN ROAD, LEFT INTO CROMPTON STREET, RIGHT INTO HILL STREET		
	11.3- WESTMEAD.		
	MANGOSUTHU HIGHWAY, Nº FREEWAY, Nº WESTERN FREEWAY, RIGHT INT ROAD, LEFT INTO ALEXANDER ROAD, LEFT INTO TRAFFORD ROAD, RIGHT I RIGHT INTO CROMPTON STREET, RIGHT INTO HILL STREET AND PROCEED	NTO GIL	LITS ROAD, LEFT INTO RICHMOND ROAD, INTO OLD MAIN ROAD,

GAZETTE LGKZNG17-2019-JUL

REGION: ALL

12.12 2202JH2202IR00049480 - DALTON TAXI RANK

FROM M4 (SOUTHERN FREEWAY), LEFT EDWIN SWALES OFF-RAMP, RIGHT INTO SOUTH COAST ROAD, INTO EDWIN SWALES VC DRIVE, INTO UMBILO ROAD, GALE STREET, MOORE ROAD, RIGHT INTO SYDNEY ROAD / WILLIAMS ROAD TO DALTON TAXI RANK.

ALTERNATIVELY SOUTH COAST ROAD, WESLEY ROAD, MAYDON ROAD, LEFT INTO MOORE ROAD, INTO WILLIAMS ROAD / SYDNEY ROAD, INTO DALTON TAXI RANK

(V) CLAIRWOOD:

(A) CLAIRWOOD VIA MONTCLAIR - MANGOSUTHU HIGHWAY, LEFT OLD SOUTH COAST, LEFT INTO PENDLEBURY ROAD, RIGHT INTO LEISCESTER ROAL LEFT INTOP KENYON HOWDEN ROAD, RIGHT INTO MONTCLAIR ROAD, RIGHT INTO WOOD ROAD, INTO ROLAND CHAPMAN DRIVE, RIGHT INTO BLAMEY ROAD, RIGHT INTO SOUTH COAST ROAD, MANGOSUTHU HIGHWAY UMLAZI

MANGOSUTHU HIGHWAY, OLD SOUTH COAST ROAD, SOUTH COAST ROAD, RIGHT INTO SIRDAR ROAD, AND RETURN ALONG SOUTH COAST ROAD, RIGHT INTO MANGOSUTHU HIGHWAY UMLAZI.

RESTRICTION: NO PICKING UP OF PASSENGERS WITHIN THE MONTCLAIR ARE FROM ENTERING PENDLEBURY ROAD UNTIL REACHING SOUTH COAST ROAD.

(VII) BLUFF

FROM MANGOSUTHU HIGHWAY, M4 (SOUTHERN FREEWAY), HIMALAYAS OFF- RAMP INTO SERVICES ROAD RIGHT INTO DURANTA ROAD LEFT INTO TARA ROAD INTO GRAYS INN ROAD AND PROCEED RIGHT INTO TARA ROAD, INTO RICHARDSON ROAD INTO WESELEY ROAD LEFT INTO LIGHTHOUSE ROAD LEFT INTO BLUFF ROAD (M16) AND PROCEED TO SOUTH COAST ROAD LEFT INTO SOUTH COAST ROAD RIGHT INTO MANGOSUTHU HIGHWAY AND PROCEED TO STARTING POINT AS PER THE FORWARD ROUTE IN REVERSE.

CONDITIONS: NO PICKING UP OF PASSENGERS ALONG THE ROUTE OTHER THAT THOSE DESTINATED FOR UMLAZI

12.13 2202IR2206LS00049481 - FROM ALL THE ROUTES (1 – 9) ABOVE INTO MANGOSUTHU HIGHWAY THEN.

10. (A.) EMAWELENI: LEFT INTO ROAD NO. 2003 AND PROCEED TO EMAWELENI AND RETURN TO UMLAZI STATION ALONG ANY OF THE ROUTES ABOVE.

10. (B.) UMSHIYENI HOSPITAL: LEFT INTO A ROAD LEADING TO EMSHIYENI HOSPITAL DROPPING OFF AND PICKING UP PASSENGERS AND RETURN TO UMLAZI STATION ALONG ANY OF THE ROUTES ABOVE.

10. (C.) EZIMBUZINI TAXI RANK: RIGHT INTO VENI YENI ROAD, INTO ROAD NO.12, INTO OLD SOUTH COAST ROAD, TO REUNION STATION TO DROP OFF PASSENGERS AND RETURN ALONG OLD SOUTH COAST ROAD, INTO ROAD NO.12 AND PROCEED TO EZIMBUZINI TAXI RANK.

FROM EZIMBUZINI TAXI RANK, INTO ROAD NO. 12 INTO VENI YENI, MANGOSUTHU HIGHWAY AND PROCEED ALONG ANY OF ROUTES (-9) ABOVE.

10 (D.) UMLAZI TO DURBAN:

(I) PINE STREET NORTH TAXI RANK: INTO THE M4, RIGHT INTO WEST STREET, FIELD STREET, PINE STREET

(II) UNIVERSITY AVENUE TAXI RANK: INTO M4, LEFT INTO MOORE ROAD, WARWICK AVENUE, ALICE STREET, RIGHT INTO GREY STREET, PINE, RUSSEL LEOPOLD ROAD, MARKET, SERVICE ROAD, UNIVERSITY AVENUE T/R.

(III) POINT ROAD: WEST STREET, RIGHT INTO POINT ROAD, RIGHT INTO BAY TERRACE, RIGHT INTO SHEPSTONE STREET, LEFT INTO PINE STREET TO PINE STREET OR UNIVERSITY AVENUE TAXI RANK.

(IV) DALTON TAXI RANK: M4 (SOUTHERN FREEWAY), LEFT EDWIN SWALES OFF-RAMP, RIGHT INTO SOUTH COAST ROAD, INTO EDWIN SWALES VC DRIVE, INTO UMBILO ROAD, GALE STREET, MOORE ROAD, RIGHT INTO SYDNEY ROAD / WILLIAMS ROAD TO DALTON TAXI RANK. ALTERNATIVELY SOUTH COAST ROAD, WISELY ROAD, MAYDON ROAD, LEFT INTO MOORE ROAD, INTOWILLIAMS ROAD / SYDNEY ROAD, INTO DALTON ROAD TAXI

(V) CLAIRWOOD:
(A) CLAIRWOOD VIA MONTCLAIR – MANGOSUTHU HIGHWAY, LEFT OLD SOUTH COAST ROAD, LEFT INTO PENDLEBURY ROAD, RIGHT INTO LEISCESTER ROAD, LEFT INTO KENYON HOWDEN ROAD, RIGHT INTO MONTCLAIR ROAD, RIGHT INTO WOOD ROAD, INTO ROLAND CHAPMAN DRIVE, RIGHT INTO BLAMEY ROAD, RIGHT INTO SOUTH COAST ROAD, MANGOSUTHU HIGHWAY UMLAZI.

(B) CLAIRWOOD – MANGOSUTHU HIGHWAY, OLD SOUTH COAST ROAD, SOUTH COAST ROAD, RIGHT INTO SIRDAR ROAD, AND RETURN ALONG SOUTH COAST ROAD, RIGHT INTO MANGOSUTHU HIGHWAY UMLAZI.

RESTRICTION: NO PICKING UP OF PASSENGERS WITHIN THE MONTCLAIR AREA FROM ENTERING PENDLEBURY ROAD UNTIL REACHING SOUTH COAST ROAD.

(VI) JACOBS:

(A). MANGOSUTHU HIGHWAY, M4 (SOUTHERN FREEWAY), HIMALAYAS ROAD OFF-RAMP, RIGHT INTO DURANTA ROAD, LEFT INTO LANSDOWNE ROAD, RIGHT INTO LERWICK ROAD, LEFT INTO CHAMBERLAIN ROAD, LEFT INTO BLUFF ROAD, LEFT INTO SOUTH COAST ROAD OR RETURN ALONG SOME ROUTE TO UMLAZI.

JACOBS VIA WERNA- MANGOSUTHU HIGHWAY, SOUTH COAST ROAD, RIGHT INTO HIMALAYAS ROAD, CONTINUE ALONG HIMALAYAS ROAD AND CONTINUE AS PER ROUTE (A)ABOVE

12.14 2202IR2202IR00049122 - M.N.R. UMLAZI WEST TAXI ASSOCIATION.

DURBAN METRO-DURBAN METRO.

FROM THE CORNER OF NQEWELE ROAD AND UKHOZI ROAD (UMLAZI STATION) ALONG NGQWELE ROAD, LEFT INTO ROAD NO804, INTO ZIHLAHLA ROAD, RIGHT INTO UKHOZI ROAD, LEFT INTO MANGOSUTHU HIGHWAY AND PROCEED TO CNR RD1202 AND MANGOSUTHU HIGHWAY (EZINDONGENI).



LGKZNG17-2019-JUL

REGION: ALL

12.15

2202IR21004R00049133 - UMLAZI TO DURBAN.

(I)PINE STREET NORTH TAXI RANK INTO THE M4, RIGHT INTO WEST STREET, FIELD STREET, PINE STREET
(II)UNIVERSITY AVENUE TAXI RANK INTO M4, LEFT INTO MOORE ROAD, WARWICK AVENUE, ALICE STREET, SOLDIERS WAY, PINE STREET, RUSSELL
STREET, LEOPOLD ROAD, MARKET ROAD, SERVICE ROAD, UNIVERSITY AVENUE TAXI RANK.
(III)POINT ROAD INTO WEST STREET, RIGHT INTO POINT ROAD, WATERFRONT, RETURN ALONG POINT ROAD, INTO SHEPSTONE STREET, BAY
TERRACE, STANGER STREET, PINE STREET TO UNIVERSITY AVENUE OR PINE STREET.
(IV) DALTON TAXI RANK: MF (SOUTHERN FREEWAY), LEFT EDWIN SWALES OFF -RAMP, RIGHT INTO SOUTH COAST ROAD, INTO EDWIN SWALES VC
DRIVE, INTO UMBILO ROAD, GALE STREET, MOORE ROAD, RIGHT INTO SYDNEY ROAD/ WILLIAMS ROAD TO DALTON TAXI RANK. ALTERNATIVELY
SOUTH COAST ROAD, WISELY ROAD, MAYDON ROAD, LEFT INTO MOORE ROAD, INTO WILLIAMS ROAD/SYDNEY ROAD, INTO DALTON ROAD TAXI RANK

(A) CLAIRWOOD VIA MONTCLAIR - MANGOSUTHU HIGHWAY, LEFT OLD SOUTH COAST ROAD, LEFT INTO PENDLEBURY ROAD, RIGHT INTO LEICESTER (R) CLAIRWOOD - MANGOSUTHU HIGHWAY, ELLI OLD SOUTH COAST ROAD, LICHT INTO FLOLED WAY AND CHAPMAN DRIVE, RIGHT INTO BLAMEY ROAD, RIGHT INTO WOOD ROAD, INTO ROLAND CHAPMAN DRIVE, RIGHT INTO BLAMEY ROAD, RIGHT INTO SOUTH COAST ROAD, MANGOSUTHU HIGHWAY...UMLAZI.

(B) CLAIRWOOD - MANGOSUTHU HIGHWAY, OLD SOUTH COAST ROAD, SOUTH COAST ROAD, RIGHT INTO SIRDAR ROAD, AND RETURN ALONG SOUTH

COAST ROAD, RIGHT INTO MANGOSUTHU HIGHWAY...UMLAZI.

RESTRICTION: NO PICKING UP OF PASSENGERS WITHIN THE MONTCLAIR AREA FROM ENTERING PENDLEBURY ROAD UNTIL REACHING SOUTH COAST ROAD. (VI) JACOBS:

(VI) JACOBS.

(A). MANGOSUTHU HIGHWAY, M (SOUTHERN FREEWAY), HIMALAYAS ROAD OFF-RAMP, RIGHT INTO

DURANTA ROAD, LEFT INTO LANSDOWNE ROAD, RIGHT INTO LERWICK ROAD, LEFT INTO CHAMBERLAIN

ROAD, LEFT INTO BLUFF ROAD, LEFT INTO SOUTH COAST ROAD OR RETURN ALONG SOME ROUTE TO UMLAZI.

(B). JACOBS VIA WERNA- MANGOSUTHU HIGHWAY, SOUTH COAST ROAD, RIGHT INTO HIMALAYAS ROAD, CONTINUE ALONG HIMALAYAS ROAD AND

CONTINUE AS PER ROUTE (A) ABOVE.

(VII) BLUFF

(VII) BLUFF:
MANGOSUTHU HIGHWAY, M4 (SOUTHERN FREEWAY), HIMALAYAS OFF-RAMP INTO SERVICES ROAD, RIGHT INTO DURANTA ROAD, LEFT INTO TARA
ROAD, INTO GRAYS INN ROAD, AND PROCEED RIGHT INTO TARA ROAD, INTO RICHARSON ROAD, INTO WESELY ROAD LEFT INTO LIGHTHOUSE ROAD
LEFT INTO BLUFF ROAD (M16), AND PROCEED TO SOUTH COAST ROAD LEFT INTO SOUTH COAST ROAD, RIGHT INTO MANGOSUTHU HIGHWAY AND
PROCEED TO STARTING POINT AS PER THE FORWARD ROUTE IN REVERSE.

CONDITIONS: NO PICKING UP OF PASSENGERS ALONG THE ROUTE OTHER THAN THOSE D.



LGKZNG17-2019-JUL

REGION: ALL

Application Number: APP0113760 1)

3) Applicant: R LUSHABA ID NO. 6309215603084

Association: NYANDEZULU TAXI ASSOCIATION

Gazette Number: LGKZNG17-2019-JUL 2)

Applicant Address: 4) O BOX 14001 MARGATE

Existing Licence Holder Address: NOT APPLICABLE 6)

Type of application: NEW OPERATING LICENCE

Existing Licence Holder: NOT APPLICABLE **ID NO.** NOT APPLICABLE

Vehicle Type: MINIBUS 9)

5)

11) Region: UGU-OGWINI

Operating Licence Number: NOTAVAILABLE 8)

1 X 15 (SEATED) + 0 (STANDING) 10)

12.1 22067A22067A00054999 - NYANDEZULU TO PORT SHEPSTONE

NYANDEZULU TAXI RANK, MBUTHWENI, SHABENI, THINGWANA RIVER, DAFELENI STORE ROAD #42, MAPHUMULO, NKOMO, DLANGENI ESIKHALENI, NDUMENI FARM TURN OFF DIP TANK, WESELI, BHULUNGA, THAFENI KWAHLONGWA, BHEQU, BRIDGE, INSINGIZI SCHOOL DI055 BACK TO P55 PROCEED TO PORT SHEPSTONE USING PARAGRAPH01 DIRECT AND RETURN NYANDEZULU P55 PROCEED TO PORT SHEPSTONE TURN RIGHT TO KWAMAMITOLO STORE ROAD #2408, SHIBE TO MASELE, MBELE MKHIZE, MATOTO TURN AROUND PROCEED AND JOIN #55 TO PORT SHEPSTONE TAXI

12.2 22067A22067A00055002 - ESIGQONGWENI TO PORT SHEPSTONE

> ESIGQOKWENI CRÈCHE, MACHI, TURN RIGHT INTO P55 INYANDEZULU KWANTAKA, BOMELA CHURCH, FAITH MISSION, KWATATA, NQOKO BOTTLE STORE, MDLUNGWANA, SANGWENI, RANK, BETINIA, SPORT GROUND, KLUSNER FARM SETTLEMENT STORE, TURN LEFT IZOTSHA ROBOTS, ZEST, APOSTOLIDEN, MEMEZI, NORWEGIAN CHURCH, KZT JOIN N2 MARBURG AND TURN RIGHT INTO MANDELA DRIVE, BATES, PORT SHEPSTONE TAXI RANK DIRECT AND RETURN

12.3 22067A2206EZ00055003 - ESIGOONGWENI TO MARGATE

> FROM ESIGQOKWENI CRÈCHE MACHU TURN RIGHT INTO P55 INYANDEZULU KWANTAKA, BOMELA CHURCH, FAITH MISSION, KWATATA, NQOKO BOTTLE STORE, MDLUNGWANA, SANGWENI RANK, BETINA SPORT GROUND, KLUSNER FARM SETTLEMENT STORE, GO THROUGH IZOTSHA ROBOTS, KWAFOSI, SOUTH COAST MALL, JOIN R620. SHELLY BEACH BUS STOP, UNION MOTORS, ST MITCHEL, UVONGO BUS STOP, DOUGLAS MITCHEL, BIRD PARK DROP OFF, FEDERATED TIMBERS, MANABA, LUCKY LOMATI, MIDAS, TURN LEFT AT ROBOT INTO MARINE DRIVE, MARGATE HOTEL, MARGATE SANDS, TURN RIGHT INTO UPLAND ROAD AND TURN RIGHT INTO ERASMUS ROAD, SAPS, AND TURN LEFT INTO 1620 TO MARGATE TAXI RANK DIRECT AND RETURN USING THE SAME ROUTE.

12.4 2206EZ2206EZ00055001 - SANGWENI TO MARGATE

FROM SANGWENI TAXI RANK TURN LEFT TO ROAD D1014, MZOTHO PICK UP, ZULU GUMBI, MTOLO PICK UP, NKOSI NDWALANE, IZOTSHA RIVER BOUNDARY TURN AROUND TO P55 TOWARDS, MARGATE DIRECT AND RETURN.

2206F42206EZ00055000 - NYANDEZULU TO MARGATE 12.5

FROM OHLANGENI (BOUNDARIES), EZIMANGWENI, MAVUNDLA SCHOOL TURN SHELEMBE FLUSNERS FARM, STAND PIPE, MSIKABA &410, SANGWENI TAXI RANK, BETHANI SPORT GROUND, BUYANI, CROSS ROBOTS P55, FOSI, SHELLY BEACH BUS STOP, TURN RIGHT AND JOIN R20. PICK & PAY, UNION MOTORS, ST MIKES DROP OFF R620, UVONGO BUS STOP, DOUGLAS MITCHEL BIRD PARK DROP OFF, FEDERATED TIMBERS, MANABA, LUCKYS LOMAN, MIDAS, INTO MARINE DRIVE, ROAD, INTO R620, TO MARGATE TAXI.

12.6 2206LS22067A10054998 - GUGULETHU TO PORT SHEPSTONE

1. GUGULETHU D916, OKHALWENI, MADLALA, RAILWAY TRACKING, TURN RIGHT TO 155 NORTON FARM. NYANDEZULU RANK, KWANTAKA, BOMELA CHURCH, FAITH CHURCH, KWATATA, NQOKO BOTTLE STORE, MDLUNGWANA, SANGWENI RANK, BETENIA, SPORT GROUND, FLUSNER FARM SETTLEMENT STORE, TURN LEFT IZOTSHA ROBOTS, ZEST, APOSTODEN, MEMEZI, NORWEGIAN CHURCH, KZT, JOIN 12 MARBURG AND TURN RIGHT MANDELA DRIVE GATES, PORT NATAL, TAJ HOTEL, TURN LEFT ROBOTS AND RIGHT INTO PORT SHEPSTONE RANK DIRECT AND RETURN.

(THESE ARE PICKING AND DROPPINGS).

ALTERNATIVE 1.

GUGULETHU D916 OKHALWENI, MADLALA, RAILWAY TRACKING, TURN LEFT ON 755 PADDOCK ROAD, TURN LEFT AT PLANGWENI, MATHANGE, MADLALA, MANSFIELD FARM, LAYNETTE ROAD, D178 MCHUNU STORE, MBUMBAZI, TURN OFF NORTON FARM, NYANDEZULU TAXI RANK, PROCEED WITH PICKUPS AND DROPS ON PARAGRAPH 01 TURN LEFT AT ROBOT T O RIDER STREET TO PORT SHEPSTONE TAXI RANK DIRECT AND RETURN.

GUGULETHU D916 OKHALWENI SPORT GROUNDS. COMMUNITY HALL ESIKHALENI. MZINDLE. KWA MAFU. NOI. THINGWANA BRIDGE. MADWALENI. MZINDLE, KWA MAFU, NO. 1 THINGWANA BRIDGE, MADWALENI, KWAMAFU NO2, RAILWAY TRACKING TURN RIGHT 155 USING ROUTE STATE ON PARAGRAPH 02.

GUGULETHU D916 OKHALWENI, MADLALA, NSANGWINI, MADLALA TURN RIGHT TO F55 NYANDEZULU, KWANTAKA, BOMELA, KWATATA, ASSEMBLIES OF GOD, SANGWENI, BUYANI, CROSS IZOTSHA ROBOTS F55, FOSI, TURN LEFT MYOLA, DRIVE INN, MC DONALD FARM, NASH GARAGE, BOBOYI RIVER, OSLO BEACH 01, OLSO BEACH 02, DAWN VIEW, SHIP WRECK, HOSPITAL, CORNER STREET, MCARTHUR STREET REYNOLD STREET, DENNIS SHEPSTONE STREET, QUARRY ROAD CROSS ROBOT AT NELSON MANDELA DRIVE INTO RIDER STREET INTO PORT SHEPSTONE TAXI RANK DIRECT



LGKZNG17-2019-JUL

1)	Application Number: APP0113774	2)	Gazette Number: LGKZNG17-2019-JUL
3)	Applicant: MFISELWA DAVIDMAKHANYA	4)	Applicant Address:
	ID NO. 6201195569080 Association: IZINGOLWENI TAXI OWNERS ASSOCIATION		P O BOX 58 IZINGOLWENI
	Addition Engagement 17th owners recognition		4260
5)	Existing Licence Holder: NOT APPLICABLE ID NO. NOT APPLICABLE	6)	Existing Licence Holder Address: NOT APPLICABLE
7)	Type of application: NEW OPERATING LICENCE	8)	Operating Licence Number: NOTAVAILABLE
9)	Vehicle Type: MINIBUS	10)	1 X 201 (SEATED) + 0 (STANDING)
11)	Region: UGU-OGWINI		
12.1	21008S21004R10050684 - IZINGOLWENI TO DURBAN		
	FROM APPROVED TAXI RANK IN IZINGOLWENI, TURN LEFT INTO 12-22, AI RANK. OFFLOAD, LOAD AND RETURN ALONG THE FORWARD ROUTE IN F		EFT INTO M4. PROCEED ALONG M4 TO DURBAN APPROVED TAXI
12.2	21008S21008S00050687 - IZINGOLWENI TO EDEN STORE		
	FROM IZINGOLWENI TAXI RANK TAKE P284 TO EDEN STORE APPROVED TREVERSE.	TAXI RANK	. OFFLOAD, LOAD AND RETURN ALONG THE FORWARD ROUTE IN
12.3	21008S21008S00050709 - IZINGOLWENI RURAL TO HARDING		
	FROM IZINGOLWENI TAXI RANK TURN LEFT TO N2-22.PROCEED ALONG N FORWARD ROUTE IN REVERSE.	12-22 INTO	HARDING TAXI RANK.OFFLOAD, LOAD AND RETURN ALONG THE
12.4	21008S21008S00050719 - IZINGOLWENI TO MARGATE		
	FROM IZINGOLWENI TAXI RANK TAKE P284 AND TURN LEFT TO P732 AND	STRAIGHT	TO MARGATE TAXI RANK AND RETURN ALONG THE SAME ROUTE.
12.5	21008S21008S00050732 - FROM IZINGOLWENI TAXI RANK TAKE P284, TUF RETURN ALONG THE FORWARD ROUTE IN REVERSE.	RN LEFT TO) P57 ROAD AND INTO BIZANA TAXI RANK. OFFLOAD, LOAD AND
12.6	21008S21008S00050736 - IZINGOLWENI TO ORIBI FLATS		
	FROM IZINGOLWENI TAXI RANK TURN TO N2-22 ORIBI FLATS AND RETUR	N ALONG	THE SAME ROUTE.
12.7	21008S21008S00050769 - IZINGOLWENI TO THONJENI / MAHLABATHINI.		
	FROM IZINGOLWENI TAXI RANK, TURN LEFT TO N2-22, TURN RIGHT TO DE	360 TO TH	DNJENI / MAHLABATHINI AND RETURN ALONG THE SAME ROUTE.
12.8	21008S21008S00050773 - IZINGOLWENI TO THUNGWA TAXI RANK.		
	FROM IZINGOLWENI TAXI RANK TURN LEFT TO N2-22, TURN RIGHT TO D1 FORWARD ROUTE IN REVERSE.	084 TO TH	UNGWA TAXI RANK. OFFLOAD, LOAD AND RETURN ALONG THE
12.9	21008S2100HE10050765 - IZINGOLWENI TO PORT SHEPSTONE TAXI RANK	ζ.	
	FROM IZINGOLWENI TAXI RANK TAKE P284, THEN TURN LEFT TO N2-22 STHE SAME ROUTE.	TRAIGHT T	HROUGH TO PORT SHEPSTONE TAXI RANK AND RETURN ALONG
12.10	22064C2206LS10050681 - IZINGOLWENI TO CHIBINI		
	FROM APPROVED TAXI RANK IN IZINGOLWENI TURN RIGHT INTO P284,INTRETURN ALONG THE FORWARD ROUTE IN REVERSE.	TO N2,TUR	N LEFT INTO P58, TO CHIBINI TAXI RANK. OFF LOAD, LOAD AND
12.11	2209WC2209WC00050609 - IZINGOLWENI TO GCILIMA BAMBULA		
	FROM APPROVED TAXI RANK IN IZINGOLWENI, INTO P284. PROCEED ALC P732 ROAD TO GCILIMA TAXI RANK, OFFLOAD, LOAD AND RETURN ALON		
12.12	KZPRERC2709712 - FROM OSIZWENI TAXI RANK OB1 STREET LEFT INTO NEWCASTLE MALL TAXI RANK AND RETURN.	P483,TURI	N LEFT JOINING N11 ROAD, TURN RIGHT ALLEN STREET, TURN TO



LGKZNG17-2019-JUL

REGION: ALL

Application Number: APP0113791 1)

Applicant: ML XABA 3) ID NO. 6602245255085

Association: OVERPORT TAXI OWNERS ASSOCIATION

Existing Licence Holder: NOT APPLICABLE 5) **ID NO. NOT APPLICABLE**

Type of application: NEW OPERATING LICENCE 7)

Vehicle Type: MINIBUS 9١

Region: DURBAN CENTRAL 11)

Gazette Number: LGKZNG17-2019-JUL 2)

4) **Applicant Address:** 48 WOODCASTLE CLOSE NEWLANDS WEST, DURBAN KWA ZULU NATAL

4037

Existing Licence Holder Address: 6)

NOT APPLICABLE

Operating Licence Number: NOTAVAILABLE 8)

1 X 22 (SEATED) + 0 (STANDING) 10)

21004R21004R00049087 - RANK NO 45 TO TREMATON ROAD 12.1

FROM RANK NO.45 IN MARKET ROAD TURN RIGHT TO WARWICK AVENUE TURN LEFT INTO CANNONGATE ROAD, WESTERN FREEWAY, YIELD LEFT INTO BEREA ROAD SOUTH TURN RIGHT TO ESSENWOOD ROAD, TURN RIGHT TO ST. THOMAS ROAD, LEFT MUSGRAVE ROAD, PROCEED TO JOIN INNES ROAD, LEFT NIMMO ROAD THEN BECOMES FERNADALE ROAD, RIGHT NORTH RIDGE TURN AROUND AT THE INTERSECTION OF TREMATON

FROM TREMATON DRIVE ALONG NORTH RIDGE ROAD RIGHT INTO ROSEBANK, BECOMING EARL HAIG ROAD, TURN RIGHT INTO RIDGE ROAD, TURN LEFT INTO BEREA ROAD NORTH INTO WESTERN FREEWAY, INTO OLD DUTCH ROAD, TURN RIGHT INTO MARKET ROAD AND PROCCEED RANK\$5 IN MARKET ROAD.

21004R21004R00049091 - RANK NO 45 TO TREMATON DRIVE

FORWARD ROUTE NO.2

FROM RANK NO.45 IN MARKET ROAD TURN LEFT INTO WEST STREET TURN LEFT INTO ALIWAL STREET TURN LEFT INTO PINE STREET TURN LEFT INTO GARDINER STREET, RIGHT INTO SMITH STREET ALONG BEREA ROAD, YIELD LEFT INTO TOLLGATE RIGHT INTO SOUTH RIDGE ALONG RIDGE TURN LEFT EARL HAIG ROAD INTO ROSEBANK ROAD LEFT NORTH RIDGE ROAD TURN AROUND AT TREMATON DRIVE.

RETURN JOURNEY NO. 2
FROM TREMADON DRIVE ALONG NORTH RIDGE ROAD RIGHT INTO ROSEBANK AVENUE, BECOME EARL HAIG ROAD RIGHT INTO RIDGE ROAD LEFT INTO BEREA ROAD NORTH, TURN RIGHT INTO CLEAVER ROAD TURN LEFT INTO BEREA ROAD, INTO WEST STREET LEFT INTO ALIWAL, LEFT INTO ORDNANCE ROAD TURN LEFT INTO LEOPOLD STEET, LEFT INTO MARKET AND PROCEED TO RANK45 MARKERT ROAD TAXI RANK. SUBJECT TO NO PASSENGER BEING PICKED UP ALONG WEST SREET

21004R21004R00049093 - MARKET ROAD TO TREMATON DRIVE FROM MARKET TURN RIGHT INTO WARWICK AVENUE,TURN LEFT INTO CANNONGATE ROAD JOIN INTO WESTERN FREEWAY YIELD LEFT INTO BEREA SOUTH, TURN RIGHT INTO ESSENWOOD ROAD TURN LEFT INTO ST THOMAS ROAD, TURN RIGHT INTO VAUSE ROAD ALONG OVERPORT DRIVE RIGHT INTO RIDGE ROAD YIELD LEFT EARL HAIG ROAD INTO ROSEBANK ROAD, LEFT INTO NORTH RIDGE TURN AROUND AT TREMATON DRIVE.

FROM TREMATON DRIVE ALONG NORTH RIDGE ROAD, RIGHT INTO ROSEBANK AVENUE BECOMING EARL HAIG ROAD TURN RIGHT INTO RIDGE ROAD LEFT INTO OVERPORT DRIVE ALONG SYDENHAM ROAD RIGHT INTO CENTENARY ROAD INTO MARKET ROAD AND RANK45 IN MARKET ROAD.



LGKZNG17-2019-JUL

REGION: ALL

Application Number: APP0113792 1)

Applicant: TS GCABA 3) ID NO. 7904205286087

Association: DURBAN LONG DISTANCE TAXI ASSOCIATION

Existing Licence Holder: NOT APPLICABLE 5) **ID NO. NOT APPLICABLE**

Type of application: NEW OPERATING LICENCE 7)

9) Vehicle Type: MINIBUS

Region: DURBAN CENTRAL 11)

Gazette Number: LGKZNG17-2019-JUL 2)

Applicant Address 4) 273 UMNGENI ROAD DURBAN 4001

Existing Licence Holder Address: 6) NOT APPLICABLE

8) Operating Licence Number: NOTAVAILABLE

10) 1 X 22 (SEATED) + 0 (STANDING)

12.1

21004R11008Z10049758 - DURBAN TO JOHANNESBURG FROM APPROVED TAXI RANK IN DURBAN TO WANDERERS STREET, JOHANNESBURG TO PARK CITY TAXI RANK NO2 DIRECT AND RETURN.

ROUTE: FROM CRABBE STREET / OSBORNE STREET TAXI RANK INTO FIRST AVENUE, EPSOME ROAD, UMGENI ROAD, LEOPOLD STREET, INTO AND ALONG N3 BY PASSING PIETERMARTIZBURG, HARRISMITH TO M2 WEST JOHANNESBURG, INTO AND ALONG HARROW ROAD, ANDERSON STREET, TROY STREET, PLAIN STREET, WANDERERS STREET, TO WANDERERS STREET TAXI RANK JOHANNESBURG AND RETURN.

ROUTE: FROM WANDERERS STREET TAXI RANK INTO PLAIN STREET, TROY STREET, ANDERSON STREET, INTO AND ALONG HARROW ROAD, INTO ANI ALONG M2 EAST, INTO AND ALONG N8 PASSING HARRISMITH, AND PIETERMARITZBURG TO DURBAN, INTO OLD DUTCH ROAD, ALICE STREET, LEFT INTO ALBERT STREET, UMGENI ROAD INTO CRABBE STREET / OSBORNE STREET TAXI RANK.

21004R21004R00049732 - DURBAN TO KRANSKOP 12.2

PROM CARTWRIGHT FLATS TAXI RANK, INTO UMGENI ROAD TURN INTO ARGYLE ROAD AND JOIN M PROCEED TO N2 AT BALLITO, PROCEED ALONG N2 INTO AND ALONG R74 BY PASSING STANGER TO KRANSKOP, RIGHT INTO MAIN ROAD KRANSKOP TO KRANSKOP TAXI RANK AND RETURN.

FROM KRANSKOP TAXI RANK, INTO MAIN ROAD, INTO AND ALONG F74 BY PASSING STANGER, INTO AND ALONG N2, JOIN M4 AT BALLITO, PROCEED ALONG M4 TO DURBAN, RIGHT INTO ARGYLE ROAD, LEFT INTO UMGENI ROAD, RIGHT INTO LEOPOLD STREET, RIGHT INTO WARWICK AVENUE, RIGHT INTO ALICE STREET, LEFT INTO ALBERT STREET TO CARTWRIGHT FLATS TAXI RANK.

21004R21004R00049746 - DURBAN TO MANGUZA 12.3

FROM APPROVED TAXI RANKS IN DURBAN TO APPROVED TAXI RANKS IN MANGUZA DIRECT AND RETURN.

FROM CARTWRIGHT FLATS TAXI RANK INTO UMGENI ROAD TURN INTO ARGYLE ROAD AND JOIN M4 PROCEED TO N2 AT BALLITO, INTO AND ALONG N2, INTO AND ALONG R38, INTO AND ALONG R38 BY PASSING JOZINI INTO AND ALONG R22 TO KWANGWANASE, INTO MAIN ROAD KWANGWANASE TO KWANGWANSE TAXI RANK AND RETURN.

FROM KWANGWANASE TAXI RANK INTO MAIN ROAD, INTO AND ALONG R22, INTO AND ALONG R38 PASSING JOZINI, INTO AND ALONG N2, JOIN M4 AT BALLITO, PROCEED ALONG M4 TO DURBAN, RIGHT INTO ARGYLE STREET, LEFT INTO UMGENI ROAD, RIGHT INTO LEOPOLD STREET, RIGHT INTO WARWICK AVENUE, RIGHT INTO ALICE STREET, LEFT INTO ALBERT STREET, TO CARTWRIGHT FLATS TAXI RANK.

12.4

21004R21004R00049751 - DURBAN TO PONGOLA APPROVED TAXI RANKS IN DURBAN TO APPROVED TAXI RANKS IN PONGOLA DIRECT AND RETURN.

FROM CARTWRIGHT FLATS TAXI RANK, INTO UMGENI ROAD, INTO ARGYLE ROAD JOIN № PROCEED TO N2 AT BALLITO, INTO AND ALONG № TO PONGOLA, TURNING INTO PONGOLA TAXI RANK AND RETURN.

FROM PONGOLA TAXI RANK, INTO AND ALONG N2, JOIN M4 AT BALLITO, PROCEED ALONG M4 TO DURBAN, RIGHT INTO ARGYLE ROAD, LEFT INTO UMGENI ROAD, RIGHT INTO LEOPOLD STREET, RIGHT INTO WARWICK AVENUE, RIGHT INTO ALICE STREET LEFT INTO ALBERT STREET, INTO CARTWRIGHT FLATS TAXI RANK.

12.5 21004R21004R00049757 - DURBAN TO FICKSBURG

FROM APPROVED TAXI RANK IN DURBAN TO APPROVED TAXI RANK IN FICKSBURG DIRECT AND RETURN FORWARD TRIP

ROUTE: FROM CARTWRIGHT FLATS TAXI RANK INTO AND ALONG UMGENI ROAD RIGHT INTO AND ALONG LEOPOLD STREET INTO AND ALONG 13 TO HARRISMITH INTO AND ALONG 1712, INTO AND ALONG R712, INTO AND ALONG R711 VIA FOURIESBERG, INTO AND ALONG 1720 FICKSBURG, INTO MC CABE STREET, INTO AND ALONG TOORN STREET TO TAXI RANK IN FICKSBURG AND RETURN.

RETURN TRIP

ROUTE: FROM FICKSBURG TAXI RANK INTO AND ALONG TOORN STREET, INTO MCCABE STREET INTO AND ALONG R6, INTO AND ALONG R711 VIA FICKSBURG, INTO AND ALONG R712 TO HARRISMITH INTO AND ALONG N3 TO DURBAN, INTO OLD DUTCH ROAD, ALICE STREET, LEFT INTO ALBERT STREET, INTO CARTWRIGHT FLATS TAXI RANK.

ALTERNATIVELY: VIA PINETOWN ON RETURN TRIPS TO DURBAN (DROP PASSENGERS ONLY):
FROM FICKSBURG TAXI RANK...TO N3 INTO AND ALONG M13 TO PINETOWN INTO AND ALONG OLD MAIN ROAD RIGHT INTO CROMPTON STREET TO
M13, JOIN N3 AT PARADISE VALLEY INTO AND ALONG N3 TO DURBAN, INTO OLD DUTCH ROAD, ALICE STREET LEFT INTO ALBERT STREET TO CARTWRIGHT FLATS TAXI RANK

NO PASSENGERS TO BE PICKED UP IN PINETOWN.

21004R21007X10049753 - DURBAN TO HLABISA FROM CRABBE STREET TAXI RANK LEFT INTO OSBORNE STREET, INTO FIRST AVENUE / STAMFORDHILL ROAD INTO ARGYLE ROAD JOIN MI PROCEED 12.6

TO N2 AT BALLITO, INTO AND ALONG № TO R618 AT MTUBATUBA, INTO AND ALONG ₱618 TO TAXI RANK AT HLABISA AND RETURN.

FROM HLABISA TAXI RANK INTO AND ALONG R618. INTO AND ALONG N2. JOIN M4 AT BALLITO, PROCEED ALONG M4 TO DURBAN, RIGHT INTO ARGYLE ROAD, LEFT INTO UMGENI ROAD, RIGHT INTO LEOPOLD STREET, RIGHT INTO WARWICK AVENUE, RIGHT INTO ALICE STREET, LEFT INTO ALBERT STREET, UMGENI ROAD TO CRABBE STREET TAXI RANK.



LGKZNG17-2019-JUL

REGION: ALL

21004R2100BF10049739 - DURBAN TO LADYSMITH/ EMNAMBITHI 12.7

> FROM CRABBE STREET TAXI RANK, INTO OSBORNE STREET INTO FIRST AVENUE, JOIN EPSOME ROAD, UMGENI ROAD INTO LEOPOLD STREET, JOIN N3 AND PROCEED ALONG N3, FROM N3 ONTO R103 AT COLENSO JOIN N11 INTO LADYSMITH AND TURN AT QUEEN STREET TO LADYSMITH TAXI RANK AND RETURN.

RETURN

FROM LADYSMITH TAXI RANK INTO QUEEN STREET, INTO N11, INTO AND ALONG R103, JOIN N3 AT COLENSO, INTO AND ALONG N8 TO DURBAN, INTO OLD DUTCH ROAD, ALICE STREET, LEFT INTO ALBERT STREET, UMGENI ROAD TO CRABBE STREET TAXI RANK.

21004R2100CQ10049742 - DURBAN TO MANDENI FROM APPROVED TAXI RANK IN DURBAN TO APPROVED TAXI RANK IN MANDINI DIRECT AND RETURN 12.8 FORWARD TRIP

ROUTE: FROM CARTWRIGHT FLATS TAXI RANK INTO UMGENI ROAD TURN INTO ARGYLE ROAD AND JOIN M4 PROCEED TO N2 AT BALLITO, INTO AND ALONG N2 UNTIL R245, INTO AND ALONG R245 VIA DARNALL TO R102, INTO AND ALONG R102 TO R258 INTO MANDINI, INTO AND ALONG MAIN ROAD MANDINI TO AMATIKULU RANKING AT THE MANDINI TAXI RANK AND RETURN.

RETURN TRIP.

ROUTE: FROM MANDINI TAXI RANK INTO AND ALONG MAIN ROAD FROM AMATIKULU, INTO F258, INTO AND ALONG R102 VIA DARNALL INTO AND ALONG R245, INTO N2, JOIN M4 AT BALLITO, PROCEED ALONG M4 TO DURBAN, RIGHT INTO ARGYLE ROAD, LEFT INTO UMGENI ROAD, RIGHT INTO LEOPOLD STREET, RIGHT INTO WARWICK AVENUE, RIGHT INTO ALICE STREET, LEFT INTO ALBERT STREET TO CARTWRIGHT FLATS TAXI RANK.

12.9

FROM CRABBE STREET TAXI RANK, INTO OSBORNE STREET, INTO FIRST AVENUE INTO EPSOME ROAD AND TURN INTO LEOPOLD STREET, INTO AND ALONG N3 AND PROCEED TO R103 AT COLENSO INTO AND ALONG R103, INTO AND ALONG M11 TO NEWCASTLE, TURN INTO ALLEN STREET, INTO KIRKLAND STREET, VOORTREKKER STREET TO NEWCASTLE TAXI RANK AND RETURN.

FROM NEWCASTLE TAXI RANK INTO VOORTREKKER STREET, INTO KIRKLAND STREET, INTO ALLEN STREET, INTO AND ALONG IN, INTO AND ALONG R103, JOIN N3 AT COLENSO, INTO AND ALONG N8 TO DURBAN, INTO OLD DUTCH ROAD, ALICE STREET

21004R22027Q10049750 - DURBAN TO STANGER 12.10

FROM APPROVED TAXI RANK IN DURBAN TO APPROVED TAXI RANK IN STANGER DIRECT AND RE TURN

ROUTE: FROM CARTWRIGHT FLATS TAXI RANK INTO UMGENI ROAD TURN INTO ARGYLE ROAD AND JOIN M4, INTO AND ALONG M4, INTO R214 VIA UMHLALI, JOIN R102 VIA SHAKASKRAAL TURN INTO CHIEF ALBERT LUTHULI STREET INTO BALCOMBE ROAD TO KWA DUKUZA/STANGER TAXI RANK AND RETURN.

RETURN TRIP

ROUTE: FROM KWADUKUZA / STANGER TAXI RANK INTO BALCOMBE ROAD, INTO CHIEF ALBERT LUTHULI STREET, JOIN THE #02 VIA SHAKASKRAAL, INTO R214 VIA UMHLALI , INTO AND ALONG MI TO DURBAN, INTO ARGYLE ROAD, LEFT INTO UMGENI ROAD, RIGHT INTO LEOPOLD STREET, RIGHT INTO WARWICK AVENUE, RIGHT INTO ALICE STREET LEFT INTO ALBERT STREET, INTO CARTWRIGHT FLATS TAXI RANK.

21004R2206LS00049749 - DURBAN TO MKUZE 12.11

FROM APPROVED TAXI RANK IN DURBAN TO APPROVED TAXI RANK IN MKUZE DIRECT AND RETURN.

FROM CARTWRIGHT FLATS TAXI RANK INTO UMGENI ROAD TURN INTO ARGYLE ROAD AND JOIN № PROCEED TO N2 AT BALLITO, INTO AND ALONG № RIGHT INTO MKUZE MAIN ROAD, INTO EAGLE AVENUE TO MKUZE TAXI RANK AND RETURN.

FROM MKUZE TAXI RANK INTO EAGLE AVENUE, INTO MAIN ROAD, INTO AND ALONG 12, JOIN M4 AT BALLITO, PROCEED ALONG 14 TO DURBAN, RIGHT INTO ARGYLE ROAD, LEFT INTO UMGENI ROAD, RIGHT INTO LEOPOLD STREET, RIGHT INTO WARWICK AVENUE, RIGHT INTO ALICE STREET, LEFT INTO ALBERT STREET TO CARTWRIGHT FLATS TAXI RANK.

21004R2206Y410049743 - DURBAN TO MELMOTH FROM APPROVED TAXI RANKS IN DURBAN TO APPROVED TAXI RANK IN MELMOTH DIRECT AND RETURN.

FROM CRABBE STREET TAXI RANK, LEFT INTO OSBORNE, INTO FIRST AVENUE / STAMFORDHILL ROAD INTO ARGYLE ROAD JOIN M4 PROCEED TO N2 AT BALLITO, INTO AND ALONG № TO R66, INTO AND ALONG R66 TO MELMOTH, INTO AND VICTORIA STREET TO MELMOTH TAXI RANK AND RETURN.

FROM MELMOTH TAXI RANK INTO VICTORIA STREET, INTO AND ALONG R66, INTO AND ALONG N2, JOIN M4 AT BALLITO; PROCEED ALONG M4 TO DURBAN, RIGHT INTO ARGYLE ROAD, LEFT INTO UMGENI ROAD, RIGHT INTO LEOPOLD STREET, RIGHT IN TO WARWICK AVENUE, RIGHT INTO ALICE STREET, LEFT INTO ALBERT STREET, INTO UMGENI ROAD TO CRABBE STREET TAXI RANK.

12.13 21004R22071P10049740 - DURBAN TO GINGINDLOVU

FROM APPROVED TAXI RANK IN DURBAN TO APPROVED TAXI RANK IN GINGINDLOVU DIRECT AND RETURN

FORWARD TRIP ROUTE: FROM CRABBE STREET TAXI RANK, INTO OSBORNE STREET, INTO FIRST AVENUE / STAMFORDHILL ROAD INTO ARGYLE ROAI JOIN M4 PROCEED TO N2 AT BALLITO, PROCEED ALONG THE N2 TO R258, INTO AND ALONG ROAD R102 TO MAIN STREET, GINGINDLOVU, CONTINUE ALONG MAIN STREET TO GINGINDLOVU TAXI RANK AND RETURN.

RETURN TRIP ROUTE: FROM GINGINDLOVU TAXI RANK INTO MAIN STREET. INTO AND ALONG RO2. INTO AND ALONG R258. INTO N2. JOIN M4 AT BALLITO, PROCEED ALONG M4 TO DURBAN, RIGHT INTO ARGYLE ROAD, LEFT INTO UMGENI ROAD, RIGHT INTO LEOPOLD STREET, RIGHT INTO WARWICK AVENUE, RIGHT INTO ALICE STREET, LEFT INTO ALBERT STREET, INTO UMGENI ROAD TO CRABBE STREET TAXI RANK.



LGKZNG17-2019-JUL

REGION: ALL

21004R22074410049747 - DURBAN TO MTUBATUBA 12.14

FROM APPROVED TAXI RANK IN DURBAN TO APPROVED TAXI RANK IN MTUBATUBA DIRECT AND RETURN

ROUTE: FROM CRABBE STREET TAXI RANK, LEFT INTO OSBORNE STREET INTO FIRST AVENUE / STAMFORDHILL ROAD INTO ARGYLE ROAD JOIN MA PROCEED TO N2 AT BALLITO, INTO AND ALONG № TO BHOBOZA ROAD (MTUBATUBA) INTO AND ALONG BHOBOZA ROAD, INTO AND ALONG RIVERVIEW ROAD, INTO AND ALONG JOHN ROSS ROAD, INTO AND ALONG NYATHI ROAD TO MTUBATUBA TAXI RANK AND RETURN.

ROUTE: FROM MTUBATUBA TAXI RANK, INTO AND ALONG NYATHI ROAD, INTO AND ALONG JOHN ROSS ROAD, INTO AND ALONG RIVERVIEW ROAD, INTO AND ALONG BHOBOZA ROAD, INTO AND ALONG NY, JOIN M4 AT BALLITO, PROCEED ALONG M4 TO DURBAN, RIGHT INTO ARGYLE ROAD, LEFT INTO UMGENI ROAD, RIGHT INTO LEOPOLD STREET, RIGHT INTO WARWICK AVENUE, RIGHT INTO ALICE STREET, LEFT INTO ALBERT STREET, UMGENI ROAD, TO GENERAL TO THE TAXIONAL PROPERTY OF THE PROP ROAD TO CRABBE STREET TAXI RANK

12.15 21004R22076I10049752 - DURBAN TO NONGOMA

FROM APPROVED TAXI RANK IN DURBAN TO APPROVED TAXI RANK IN NONGOMA.

FORWARD TRIP.

ROUTE: FROM CRABBE STREET TAXI RANK LEFT INTO OSBORNE STREET, INTO FIRST AVENUE / STAMFORDHILL ROAD INTO ARGYLE ROAD AND JOIN M4 PROCEED TO N2 AT BALLITO, INTO AND ALONG № TO R66, INTO AND ALONG R66 BY PASSING ESHOWE, INTO AND ALONG R34, TURN TO R66 TO NONGOMA BY PASSING ULUNDI TO NONGOMA TAXI RANK AND RETURN.

ROUTE: FROM NONGOMA TAXI RANK, TURN INTO R66 BY PASSING ULUNDI, INTO AND ALONG R84, INTO AND ALONG R66 BY PASSING ESHOWE, INTO AND ALONG N2, JOIN M4 AT BALLITO, PROCEED ALONG M4 TO DURBAN, RIGHT INTO ARGYLE ROAD, LEFT INTO UMGENI ROAD, RIGHT INTO LEOPOLD STREET, RIGHT INTO WARWICK AVENUE, RIGHT INTO ALICE STREET, LEFT INTO ALBERT STREET, UMGENI ROAD, TO CRABBE STREET TAXI RANK.

12.16 21004R2207BP10049733 - DURBAN TO DUNDEE

> FROM CRABBE STREET TAXI RANK, INTO OSBORNE STREET, INTO FIRST AVENUE JOIN EPSOME ROAD, UMGENI ROAD INTO LEOPOLD STREET JOIN N3 AND PROCEED ALONG N3 TO R103 AT COLENSO, ALONG R103, JOIN N11 PROCEED TO R692 TO DUNDEE INTO AND ALONG R68, INTO DUNDEE AND TURN TO VICTORIA STREET TAXI RANK IN DUNDEE AND RETURN.

> FROM VICTORIA STREET TAXI RANK INTO AND ALONG F68, INTO AND ALONG F692, INTO AND ALONG N11, INTO AND ALONG R103, JOIN N3 AT COLENSO, INTO AND ALONG N3 TO DURBAN, OLD DUTCH ROAD, ALICE STREET, LEFT INTO ALBERT STREET, UMGENI ROAD TO CRABBE STREET TAXI

12.17

21004R2207FP10049745 - DURBAN TO BABANANGO FROM APPROVED TAXI RANK IN DURBAN TO APPROVED TAXI RANK IN BABANANGO DIRECT AND RETURN.

FROM CARTWRIGHT FLATS TAXI RANK INTO UMGENI ROAD TURN INTO ARGYLE ROAD AND JOIN M4 PROCEED TO N2 AT BALLITO, INTO AND ALONG THE N2 TO R66, INTO AND ALONG R66, LEFT INTO AND ALONG R68 TO TAXI RANK AT BABANANGO AND RETURN.

RETURN TRIP

FROM BABANANGO TAXI RANK INTO AND ALONG R68, INTO AND ALONG R66, INTO N2, JOIN M4 AT BALLITO; PROCEED ALONG M4 TO DURBAN, RIGHT INTO ARGYLE ROAD, LEFT INTO UMGENI ROAD, RIGHT INTO LEOPOLD STREET, RIGHT INTO WARWICK AVENUE, RIGHT INTO ALICE STREET, LEFT INTO ALBERT STREET, TO CARTWRIGHT FLATS TAXI RANK.

12.18

21004R2207J510049756 - DURBAN TO VRYHEID FROM APPROVED TAXI RANK IN DURBAN TO APPROVED TAXI RANK IN VRYHEID DIRECT AND RETURN

FORWARD TRIP

ROUTE: FROM CRABBE STREET TAXI RANK LEFT INTO OSBORNE STREET, INTO FIRST AVENUE, STAMFORDHILL ROAD JOIN M PROCEED TO N2 AT BALLITO INTO AND ALONG N2, TO R66 VIA GINGINDLOVU INTO AND ALONG R34 VIA MELMOTH AND CONTINUE TO VRYHEID EAST ON R34 JOIN STRETCH STREET AND TURN AT BOCRET STREET TO VRYHEID TAXI RANK AND RETURN.

RETURN TRIP

ROUTE: FROM VRYHEID TAXI RANK INTO BOCRET STREET, INTO STRETCH STREET, INTO 184 WEST, INTO AND ALONG 1834 VIA MELMOTH, INTO AND ALONG R66 VIA GINGINDLOVU, INTO AND ALONG 12, JOIN M4 AT BALLITO, PROCEED ALONG M4 TO DURBAN, RIGHT INTO ARGYLE ROAD, LEFT INTO UMGENI ROAD, RIGHT INTO LEOPOLD STREET, RIGHT INTO WARWICK AVENUE, RIGHT INTO ALICE STREET, LEFT INTO ALBERT STREET, UMGENI ROAD. TO CRABBE STREET TAXI RANK.

NB: RETURN JOURNEY

THE RETURN TRIP IS THE FORWARD TRIP IN REVERSE SAVE AND EXCEPT WHERE ONE WAY STREETS IN CITY AREAS DO NOT ALLOW THIS WHEREUPON THE ROUTE SHALL BE AS CLOSE AS POSSIBLE TO THAT OF THE FORWARD TRIP AND AS PRESCRIBED BY THE RELEVANT LOCAL

12.19 21004R2207TM10049736 - DURBAN TO HLUHLUWE

> FROM CRABBE STREET TAXI RANK, INTO OSBORNE STREET, INTO FIRST AVENUE / STAMFORDHILL ROAD INTO ARGYLE ROAD JOIN M PROCEED TO N2 AT BALLITO, INTO AND ALONG № TO R22 AT HLUHLUWE INTO MAIN ROAD HLULUWE, INTO HLULUWE TAXI RANK AND RETURN.

RETURN

REFORM FLULUWE TAXI RANK, INTO MAIN ROAD, INTO AND ALONG R2, INTO AND ALONG N2, JOIN M4 AT BALLITO; PROCEED ALONG M4 TO DURBAN, RIGHT INTO ARGYLE ROAD, LEFT INTO UMGENI ROAD, RIGHT INTO LEOPOLD STREET, RIGHT INTO WARWICK AVENUE, RIGHT INTO ALICE STREET, LEFT INTO ALBERT STREET, INTO UMGENI ROAD TO CRABBE STREET TAXI RANK

12.20 21004R2207W310049734 - DURBAN TO RICHARDS BAY

FROM CRABBE STREET TAXI RANK, INTO OSBORNE STREET, INTO FIRST AVENUE / STAMFORDHILL ROAD INTO ARGYLE ROAD JOIN M PROCEED TO N2 AT BALLITO, INTO AND ALONG N2 TO R34, INTO AND ALONG R34 (JOHN ROSS HIGHWAY), INTO AND ALONG BULLION ROAD, INTO KRUGER RAND ROAD TO RICHARDSBAY TAXI RANK AND RETURN.

FROM RICHARDSBAY TAXI RANK, INTO KRUGER RAND ROAD, INTO AND ALONG BULLION ROAD, ALONG 184 (JOHN ROSS HIGHWAY), INTO AND ALONG N2, JOIN M4 AT BALLITO, PROCEED ALONG M4 TO DURBAN, RIGHT INTO ARGYLE ROAD, LEFT INTO UMGENI ROAD, RIGHT INTO LEOPOLD STREET, RIGHT INTO WARWICK AVENUE, RIGHT INTO ALICE STREET, LEFT INTO ALBERT STREET, INTO UMGENI ROAD INTO CRABBE STREET TAXI RANK.



LGKZNG17-2019-JUL

REGION: ALL

21004R2207XJ10049741 - DURBAN TO EMPANGENI 12.21

FROM APPROVED TAXI RANK IN DURBAN TO APPROVED TAXI RANKS IN EMPANGENI DIRECT AND RETURN.

FROM CRABBE STREET TAXI RANK, INTO OSBORNE STREET, INTO FIRST AVENUE / STAMFORDHILL ROAD INTO ARGYLE ROAD JOIN M PROCEED TO N2 AT BALLITO, INTO AND ALONG N2 TO R66, INTO AND ALONG R66 BY PASSING GINGINDLOVU, INTO ALONG R102 TO EMPANGENI, LEFT INTO AND ALONG JOHN ROSS HIGHWAY TO EMPANGENI". TAXI RANK AND RETURN.

FROM EMPANGENI "A" TAXI RANK INTO AND ALONG JOHN ROSS HIGHWAY, RIGHT INTO R02, INTO AND ALONG R66 BY PASSING GINGINDLOVU, INTO AND ALONG N2, JOIN M4 AT BALLITO, PROCEED ALONG M4 TO DURBAN, RIGHT INTO ARGYLE ROAD, LEFT INTO UMGENI ROAD, RIGHT INTO LEOPOLD STREET, RIGHT INTO WARWICK AVENUE, RIGHT INTO ALICE STREET, LEFT INTO ALBERT STREET, INTO UMGENI ROAD TO CRABBE STREET TAXI RANK

FROM CRABBE STREET TAXI RANK, INTO OSBORNE STREET, INTO FIRST AVENUE / STAMFORDHILL ROAD INTO ARGYLE ROAD JOIN M PROCEED TO N2 AT BALLITO, INTO AND ALONG № TO R66, INTO AND ALONG R66 BY PASSING GINGINDLOVU INTO AND ALONG R102, INTO AND ALONG TANNER ROAD (EMPANGENI RAIL), TO "B" RANK EMPANGENI RAIL AND RETURN.

FROM "B" RANK EMPANGENI RAIL INTO AND ALONG TANNER ROAD, INTO AND ALONG 1902, INTO AND ALONG 1966 BY PASSING GINGINDLOVU, INTO N2, JOIN M4 AT BALLITO, PROCEED ALONG M4 TO DURBAN, RIGHT INTO ARGYLE ROAD, INTO UMGENI ROAD, RIGHT INTO LEOPOLD STREET, RIGHT INTO WARWICK AVENUE, RIGHT INTO ALICE STREET, LEFT INTO ALBERT STREET, INTO UMGENI ROAD TO CRABBE STREET TAXI RANK.

12.22 21004R7100MF10049760 - DURBAN TO WELKOM.

ROUTE: FROM CARTWRIGHT FLATS TAXI RANK INTO AND ALONG UMGENI ROAD, RIGHT INTO AND ALONG LEOPOLD STREET INTO AND ALONG **N** TO HARRISMITH, INTO AND ALONG N5 VIA BETHLEHEM, SENEKAL, INTO AND ALONG R70 VIA VENTERSBERG, INTO AND ALONG R73 VIA VIRGINIA INTO AND ALONG POWER ROAD TO CONSTANTIA / MOTHUSI ROAD TO TAXI RANK IN WELKOM AND RETURN.

RETURN TRIP.

ROUTE: FROM WELKOM TAXI RANK INTO CONSTANTIA / MOTHUSI ROAD, INTO AND ALONG POWER ROAD, INTO AND ALONG R3 VIA VIRGINIA, INTO AND ALONG R3 VIA VIRGINIA, INTO AND ALONG R3 VIA VIRGINIA, INTO AND ALONG R3 TO DURBAN, INTO OLD DUTCH ROAD, ALICE STREET, LEFT INTO ALBERT STREET, INTO CARTWRIGHT FLATS TAXI RANK.

ALTERNATIVELY: VIA PINETOWN ON RETURN TRIPS TO DURBAN (DROP PASSENGERS ONLY).

FROM WELKOM...TO N3 INTO AND ALONG M13 TO PINETOWN INTO AND ALONG OLD MAIN ROAD RIGHT INTO CROMPTON STREET TO M13, JOIN N3 AT PARADISE VALLEY INTO AND ALONG N3 TO DURBAN INTO OLD DUTCH ROAD, ALICE STREET TO CARTWRIGHT FLATS TAXI RANK.

NO PASSENGERS TO BE PICKED UP IN PINETOWN

NR: RETURN JOURNEY

THE RETURN TRIP IS THE FORWARD TRIP IN REVERSE SAVE AND EXCEPT WHERE ONE WAY STREETS IN CITY AREAS DO NOT ALLOW THIS WHER EUPON THE ROUTE SHALL BE AS CLOSE AS POSSIBLE TO THAT OF THE FORWARD TRIP AND AS PRESCRIBED BY THE RELEVANT LOCAL AUTHORITY.

12.23

21004R7203CE10049759 - DURBAN TO QWA QWA FROM APPROVED TAXI RANK IN DURBAN TO APPROVED TAXI RANK IN QWAQWA DIRECT AND RETURN

FORWARD TRIP

ROUTE: FROM CARTWRIGHT FLATS TAXI RANK INTO AND ALONG UMGENI ROAD, INTO AND ALONG LEOPOLD STREET, INTO AND ALONG NITO HARRISMITH FROM HARRISMITH ALONG R712, INTO AND ALONG R57 TO PHUTHADITJABA INTO AND ALONG MAMPOI STREET TO QWAQWA TAXI RANK

ALTERNATIVELY...INTO AND ALONG N3 TO R74, INTO AND ALONG R74, TO R712, INTO AND ALONG R712, INTO AND ALONG R57 TO PHUTHADITJABA, MAMPOI STREET TO QWAQWA TAXI RANK AND RETURN.

ROUTE: FROM QWAQWA TAXI RANK INTO AND ALONG MAMPOI STREET, INTO AND ALONG 87, INTO AND ALONG R712 TO HARRISMITH, INTO AND ALONG N3 TO DURBAN, INTO OLD DUTCH ROAD, ALICE STREET, LEFT INTO ALBERT STREET, INTO CARTWRIGHT FLATS TAXI RANK

ALTERNATIVELY: VIA PINETOWN ON RETURN TRIPS TO DURBAN (DROP PASSENGERS ONLY).

FROM: QWAQWA TAXI RANK..TO N3 INTO AND ALONG M13 TO PINETOWN INTO AND ALONG OLD MAIN ROAD RIGHT INTO CROMPTON STREET TO M13, JOIN N3 AT PARADISE VALLEY INTO AND ALONG N3 TO DURBAN INTO OLD DUTCH ROAD, ALICE STREET LEFT INTO ALBERT STREET TO CARTWRIGHT FLATS TAXI RANK.

NO PASSENGERS TO BE PICKED UP IN PINETOWN

12.24

2206LS2206YW10049731 - DURBAN TO MAHLABATHINI FROM CRABBE STREET TAXI RANK, INTO OSBORNE STREET, INTO FIRST AVENUE / STAMFORDHILL ROAD INTO ARGYLE ROAD AND JOIN № PROCEED TO N2 AT BALLITO, INTO AND ALONG № TO R66, INTO AND ALONG R66 BY PASSING ESHOWE, INTO AND ALONG R34, RIGHT INTO AND ALONG R66 TO ULUNDI, INTO PRINCESS MAGOGO STREET TO ULUNDI TAXI RANK AND RETURN.

FROM ULUNDI TAXI RANK INTO PRINCESS MGOGO STREET, INTO AND ALONG R66, INTO AND ALONG R34, INTO AND ALONG R66 BY PASSING ESHOWE INTO AND ALONG N2, JOIN M4 AT BALLITO, PROCEED ALONG M4 TO DURBAN, RIGHT INTO ARGYLE ROAD, LEFT INTO UMGENI ROAD, RIGHT INTO LEOPOLD STREET, RIGHT INTO WARWICK AVENUE, RIGHT INTO ALICE STREET, LEFT INTO ALBERT STREET, INTO UMGENI ROAD TO CRABBE STREET

12.25 2206LS22071P10053699 - DURBAN TO GINGINDLOVU

FROM APPROVED TAXI RANK IN DURBAN TO APPROVED TAXI RANK IN GINGINDLOVU DIRECT AND RETURN.

ROUTE: FROM CRABBE STREET TAXI RANK, INTO OSBORNE STREET, INTO FIRST AVENUE/STAMFORDHILL ROAD INTO ARGYLE ROAD JOIN M PROCEED TO N2 AT BALLITO, PROCEED ALONG THE N2 TO R258, INTO AND ALONG R258, INTO AND ALONG ROAD R102 TO MAIN STREET, GINGINDLOVU, CONTINUE ALONG MAIN STREET TO GINGINDLOVU TAXI RANK AND RETURN.

RETURN TRIP

ROUTE: FROM GINGINDLOVU TAXI RANK INTO MAIN STREET, INTO AND ALONG P258, INTO N2, JOIN M4 AT BALLITO; PROCEED ALONG M4 TO DURBAN, RIGHT INTO ARGYLE ROAD, LEFT INTO UMGENI ROAD, RIGHT INTO LEOPOLD STREET, RIGHT INTO WARWICK AVENUE, RIGHT INTO ALICE STREET, LEFT INTO ALBERT STREET, INTO UMGENI ROAD TO CRABBE STREET TAXI RANK.



LGKZNG17-2019-JUL

REGION: ALL

12.26 | 2206LS22071T10049748 - DURBAN TO ESHOWE

FROM APPROVED TAXI RANK IN DURBAN TO APPROVED TAXI RANK IN ESHOWE DIRECT AND RETURN.

FROM CRABBE STREET TAXI RANK, LEFT INTO OSBORNE STREET INTO FIRST AVENUE / STAMFORDHILL ROAD INTO ARGYLE ROAD JOIN M4 PROCEED TO N2 AT BALLITO, CONTINUE ALONG № TO R66, INTO AND ALONG R66, TO ESHOWE, INTO AND ALONG JOHN ROSS HIGHWAY, INTO OSBORNE ROAD TO ESHOWE TAXI RANK AND RETURN.

RETURN

FROM ESHOWE TAXI RANK INTO OSBORNE ROAD, INTO AND ALONG JOHN ROSS HIGHWAY, INTO AND ALONG **R**6, INTO AND ALONG N2, JOIN M4 AT BALLITO, PROCEED ALONG M4 TO DURBAN, RIGHT INTO ARGYLE ROAD, LEFT INTO UMGENI ROAD, RIGHT INTO LEOPOLD STREET, RIGHT INTO WARWICK AVENUE, RIGHT INTO ALICE STREET, LEFT INTO ALBERT STREET, UMGENI ROAD TO CRABBE STREET TAXI RANK.

12.27 KZPRERC2728038 - DURBAN TO STANDERTON.

FROM OSBORNE ROAD TAXI RANK, LEFT TO FIRST AVENUE, BECOMES EPSOM ROAD, WHICH BECOMES INGUCE, RIGHT DAVID WEBSTER (LEOPOLD STREET), INTO N3, PASS MOOI RIVER OFF RAMP AND TURN RIGHT TO RI03, PASS COLENSO, PASS ROOSBOM OFF RAMP AND TURN RIGHT TO N11, INTO LYELL STREET, LYELL STREET, EVELL STREET, PASS VOLKSRUST, RIGHT TO GOVAN MBEKI DRIVE, INTO R23 PASS PERDEKOP, R23 BECOMES R546, RIGHT TO VRY STREET, RIGHT TO BURGER STREET INTO BURGER STREET INTO BURGER STREET TAXI RANK.

RETURN ROUTE.

FROM STANDERTON TAXI RANK IN BURGER STREET, INTO MONANI MASIYELA STREET, LEFT TO VRY STREET, LEFT TO £3, RIGHT TO ADELADE TAMBO STREET, LEFT TO N1 OFF RAMP AND TURN LEFT TO R103, PASS ROOSBOM AND COLENSO OFF RAMP AND LEFT TO N3, PASS ALL PLACES MENTIONED BEFORE ON N3, LEFT TO OLD DUTCH ROAD, INTO JOHANNES NKOSI (ALICE STREET), LEFT TO INGCUCE (ALBERT STREET), INTO UMNGENI ROAD, LEFT TO CRABBE STREET TAXI RANK.

12.28 KZPRERC2728283 - DURBAN TO WITBANK.

FROM OSBORNE ROAD TAXI RANK, LEFT TO FIRST AVENUE, BECOMES EPSOM ROAD, WHICH BECOMES INGUCE, RIGHT DAVID WEBSTER (LEOPOLD STREET), INTO N3, PASS MOOI RIVER OFF RAMP AND TURN RIGHT TO RI03, PASS COLENSO, PASS ROOSBOM OFF RAMP AND TURN RIGHT TO N11, INTO LYELL STREET, LYELL STREET BECOMING N1, PASS LADYSMITH, PASS NEWCASTLE, PASS CHARLESTOWN, PASS VOLKSRUST, PASS AMERSFORT, PASS ERMELO, PASS HENDRINA, LEFT TO R88, RIGHT TO R542, RIGHT TO R544, RIGHT TO BEAUTY AVENUE, TO DUVAN TAXI RANK IN WITBANK.

RETURN ROUTE.

FROM DUVAN TAXI RANK IN WITBANK, LEFT TO BEAUTY STREET, LEFT TO 1844, RIGHT TO 1935, LEFT TO 1917, RIGHT TO 1935, INTO 1911 OFF RAMP AND LEFT TO 1930, PASS ROOSBOM AND COLENSO OFF RAMP AND LEFT TO 1930, LEFT TO OLD DUTCH ROAD, INTO JOHANNES NKOSI (ALICE STREET), LEFT TO INGCUCE (ALBERT STREET), INTO UMNGENI ROAD, LEFT TO CRABBE STREET TAXI RANK.

12.29 KZPRERC2728577 - DURBAN TO VEREENIGING

FROM OSBORNE ROAD TAXI RANK, LEFT TO FIRST AVENUE, BECOMES EPSOM ROAD, WHICH BECOMES INGUCE, RIGHT DAVID WEBSTER (LEOPOLD STREET), INTO N3, PASS PIETERMARITZBURG, PASS MOOI RIVER, PASS HARRISMITH, PASS WARDEN, LEFT TO 164, LEFT TO R42, RIGHT TO GENERAL HERTZOG STREET, LEFT TO UNION STREET, TO VEREENIGING TAXI RANK (R\$22) AND RETURN ON THE SAME ROUTE.

RETURN ROUTE

FROM VEREENIGING TAXI RANK (R\$022), RIGHT TO GENERAL HERTZOG, RIGHT R\$4, TO N3, PASS ALL ABOVE MENTIONED PLACES THAT ARE ON THE N3 AND THEN LEFT TO OLD DUTCH ROAD, INTO JOHANNES NKOSI (ALICE STREET), LEFT TO INGUCE (ALBERT STREET), INTO UMGENI ROAD, LEFT TO CRABBE STREET TAXI RANK.



LGKZNG17-2019-JUL

REGION: ALL

Operating Licence Number: LGKZN1003000665

Gazette Number: LGKZNG17-2019-JUL

Existing Licence Holder Address:

1 X 15 (SEATED) + 0 (STANDING)

Applicant Address:

NOT APPLICABLE

MARGATE 4275

Application Number: APP0113793 1)

Applicant: AM NZAMA 3) ID NO. 8209165529081

Association: BAMBANANI TAXI ASSOCIATION(KZN)

Existing Licence Holder: NOT APPLICABLE 5)

ID NO. NOT APPLICABLE

- Type of application: NEW OPERATING LICENCE
- 9) Vehicle Type: MINIBUS Region: UGU-OGWINI

11)

7)

12.1 2206FG220BGG00194259 - PORT EDWARD TO WOZA / NZIMAKWE ROUTE.

FROM PORT EDWARD TAXI RANK TURN RIGHT INTO MAIN ROAD ROBOT, PROCEED 161 TOLL TOWARDS MARGATE, PROCEED 161 PALM BEACH, TURN LEFT TOWARDS IZINGOLWENI. NZIMAKWE ROAD ---TARR ROAD, PROCEED TO MUNSTER ROAD ?MUNSTER SHOPPING CENTRE, TURN RIGHT INTO IZINGOLWENI GRAVEL ROAD PASS JERICHO STORE PICK UP AND DROP OFF AT GATE STORE, THONGASI ROAD 16097, TURN RIGHT D0861- WOZA ROAD, PROCEED STRAIGHT ALONG WOZA ROADD, TURN LEFT TO PORT EDWARD TAXI RANK

2)

4)

6)

8)

10)

12.2 2206FG220BGG00194260 - PORT EDWARD - XOLO/ GCILIMA ROUTE

FROM PORT EDWARD / XOLO/ GCILIMA ROUTEPORT EDWARD TAXI RANK TOWARDS XOLO ROUTE TRIBAL AREA, PORT EDWARD/ IZINGOLWENI TARR ROAD, TURN RIGHT PENDUKA TOWARDS GCILIMA AND MARGATE TAXI RANK, PROCEED WITH GRAVEL ROAD --- PENDUKA MANZAMHLOPHE GRAVEL ROAD, PROCEED PASS JABULANI STORE D1095 GRAVEL XOLO SERVICE GRAVEL ROAD, PROCEED ALONG TOWARDS GCILIMA, KWA MKHIZE STORE? DROP OFF AND PICK UP, TURN LEFT TO D1092 NKOTHANENI, TURN AROUND AT NKOTHANENI/THUTHUKA TAXI RANK, TURN RIGHT OKHUSHWINI GRAVEL ROAD, THOKOTHE ROAD SERVICE DELIHLAZO TAXI RANK, TURN AROUND SAME BACK.

2206FG22067A00194261 - PORT EDWARD TO PORT SHEPSTONE

FROM PORT EDWARD TAXI RANK TURN RIGHT TO THE ROBOT, AT THE ROBOT TURN LEFT TO \$1 AND PROCEED WITH R61 TOWARDS MUNSTER PICK UP AND DROP OFF AT MUNSTER, PROCEED TO TRAFALGAR PICK UP AND DROP OFF AND PROCEED TOWARDS SAN LAMEER PICK UP AND DROP OFF AND PROCEED TOWARDS SAN LAMEER PICK UP AND DROP OFF AND PROCEED TOWARDS SOUTHBROOM BUS STOP PICK UP AND DROP. PROCEED TOWARDS SAN LAMEER PICK UP AND DROP OFF AT MANABA BUS STOP, PROCEED WITH R620 MARINE DRIVE TO MANABA PICK UP AND DROP OFF AT MANABA BUS STOP, PROCEED WITH MARINE DRIVE UVONGO PICK UP AND DROP OFF UVONGO BUS STOP, PROCEED TO ST MICHAELS PICK UP AND DROP OFF AT ST MICHAELS, PROCEED TO SHELLY BEACH STOP AT ABRI SPIES PICK UP AND DROP OFF, PROCEED WITH MARINE DRIVE TOWARDS MC DONALDS FARM STOP AND DROP OFF PORT SHEPSTONE TECHNIKON PROCEED WITH R61TURN RIGHT AT QUARRY ROAD INTERSECTION TURN LEFT IN BAZLEY ROAD TURN LEFT INTO CORNNER ROAD TURN RIGHT IN MC ARTHUR STREET TURN RIGHT IN DENNIS SHEPSTONE TURN LEFT IN RYDER STREET ACROSS SON MANDELA INTO PORT SHEPSTONE TAXI RANK SAME ROUTE BACK TO PORT EDWARD (CHANGE OF STARTING POINT) AS PER THE DECISION OF THE BOARD

12.4 2206EV2206EZ00194264 - MVUTSHINI TO MARGATE.

> FROM MVUTSHINI STAR POINTS TAXI RANK, PROCEED WITH GRAVEL ROAD TO MANKUNTSHANE PICK UP AT MBHELE BUS STOP. TURN RIGHT TO D1091 AT BANGUNI STORE PICK UP BANGUNI STORE, PROCEED THEN TURN LEFT INTO GRAVEL ROAD OATLANDS TOWARDS GAMALAKHE, TURN RIGHT INTO FASCADALE ROAD TO RAMSGATE PICK UP AND DROP OFF RAMSGATE TURN LEFT WITH 1820 TO MARGATE-PROCEED WITH MARINE DRIVE TURN RIGHT TO MARGATE TAXI RANK, SAME ROUTE BACK TO MVUTSHINI.

12.5 2206EO2206EZ00194265 - 8.GCILIMA ROUTE TO MARGATE

FROM GCILIMA TAXI RANK, GCILIMA ROAD, MARGATE SERVICE TURN LEFT NKAMPINI MBAMBI HIGH SCHOOL PICK UP AND DROP OFF, MQADI STOPPING ZONE TURN RIGHT D203 BHOKODISA, STOP AT MHLABULUNGILE SCHOOL, THANDOKUHLE / SHAKA STORE DROP OFF AND PICK UP, PROCEED ALONG D203, TURN LEFT AT R61 TOWARDS MARGATE, TURN LEFT AT RAMSGATE TURN OFF, TURN LEFT IN MARINE DRIVE, TURN RIGHT INTO EMOYENI TAXI RANK, AND RETURN OPPOSITE ROUTE BACK.

12.6 220BGY2206EZ00194266 - .LAMONT ROUTE- MARGATE

FROM MANKUNTSHANE RANK, TURN RIGHT GRAVEL ROAD D1091, STOP MLONDE HIGH SCHOOL, PROCEED ALONG D1091 GRAVEL ROAD, DLAMINI STOP PICK UP AND DROP OFF, MTHOMBOTHI SCHOOL STOPPING ZONE, PROCEED ALONG TO LUDIMALA CLINIC --- PICK UP AND DROP OFF ZONE, LAMONT BIG STOP? DROP OFF AND PICK UP? DIP TANK, TURN OFF TO SERVICE ROAD NGWEMABALA, TURN TOWARDS SUNDUZA TAXI RANK. USE THE SAME ROUTE BACK TO MARGATE TAXI RANK AND RETURN.

12.7 220BGG2206EZ00194262 - PORT EDWARD TO MARGATE.

> FROM PORT EDWARD TAXI RANK TURN RIGHT TO THE ROBOT, AT THE ROBOT TURN LEFT TO R1 AND PROCEED WITH R61 TOWARDS MUNSTER PICK UP AND DROP OFF AT MUNSTER, PROCEED TO TRAFALGAR PICK UP AND DROP OFF AND PROCEED TOWARDS SAN LAMEER PICK UP AND DROP OFF MARINA BEACH PROCEED TOWARDS SOUTHBROOM BUS STOP PICK UP AND DROP OFF, PROCEED STRAIGHT WITH R61, TURN LEFT TO ALFORD ROAD AND TURN RIGHT WITH ALFORD TO 622, PROCEED WITH R620 TO EMOYENI TAXI RANK, SAME ROUTE BACK TO THE RANK.

12.8 2206EO2206EZ00194263 - GCILIMA TO MARGATE GCILIMA TAXI RANK.

> FROM GCILIMA R-D MARGATE, SERVICE TURN LEFT NKAMPINI-MBAMBI HIGH SCHOOL PICK UP DROP OFF MQADI STOPPING ZONE, TURN RIGHT D203-BHOKODISA, STOP AT MHLABULUNGILE SCHOOL, THANDOKUHLE STORE/SHAKA STORE DROP OFF AND PICK UP, PROCEED ALONG D203, TURN LEFT R61 TOWARDS MARGATE, TURN LEFT AT RAMSGATE TURN OFF, TURN RIGHT AT ALFORD AVENUE, TURN LEFT IN MARINE DRIVE, TURN INTO EMOYEI TAXI RANK, RETURN SAME BACK TO GCILIMA.

12.9 220BGG2206FG00194258 - PORT EDWARD / BRAEMAR/IZINGOLWENI/ MARGATE ROUTE

STARTING POINT – BREAMER ROAD, IZINGOLWENI, PORT EDWARD TURN LEFT INTO BREAMER ROAD. PROCEED ALONG BREAMER ROAD TOWARDS IZINGOLWENI, TURN RIGHT- GRAVEL ROAD BREAMER /NZIMAKWE ROAD, ENKONENI STORE- DROP OFF AND PICK UP, PROCEED ALONG GRAVEL ROAD – ENKONENI TOWARDS NZIMAKWE, PROCEED ALONG, PASS ENTABENI SCHOOL, PROCEED SOMPISI STORE, TURN LEFT 1861 TO WOZA, PROCEED TO BHAMBULA TAXI RANK, THONGASI ROAD TOWARDS PORT EDWARD, PROCEED PASS THONGASI SCHOOL, THONGASI TAXI RANK, BALULA ROAD, TURN RIGHT TOWARDS PORT EDWARD TAXI RANK, SAME ROUTINE BACK.



LGKZNG17-2019-JUL

REGION: ALL

1) Application Number: APP0113796

3) Applicant: FB MAHOMOUD ID NO. 7410070118082

Association: PINETOWN TAXI OWNERS ASSOCIATION(LINKRD)

5) Existing Licence Holder: NOT APPLICABLE ID NO. NOT APPLICABLE

7) Type of application: NEW OPERATING LICENCE

9) Vehicle Type: MINIBUS TAXI

11) Region: DURBAN WEST

2) Gazette Number: LGKZNG17-2019-JUL

4) Applicant Address: 71 SIMLA STREET SHALLCROSS 2192

6) Existing Licence Holder Address:

NOT APPLICABLE

8) Operating Licence Number: LKNKZN0111066

10) 1 X 9-16 (SEATED) + 0 (STANDING)

12.1 2206RK21004R00049630 - PINETOWN TO DURBAN

FROM LINK ROAD TAXI RANK IN PINETOWN, LEFT INTO FORD ROAD, INTO CHAPEL STREET, RIGHT INTO CROMPTON STREET, LEFT INTO UNDERWOOI ROAD ALONG BARTLETT ROAD, STAPPLETON ROAD, ENTABENI ROAD AND CARVELL ROAD TO MAIN ROAD (M5) AND PROCEED ALONG M5 WHICH BECOMES SARNIA ROAD INTO UNBILO (R102), RIGHT INTO BEREA ROAD, INTO LANCERS ROAD, LEFT INTO WARWICK AVENUE, RIGHT INTO ALICE STREET, RIGHT INTO SOLDIERS WAY, LEFT INTO COMMERCIAL ROAD. LEFT INTO ALIWAL STREET, LEFT INTO ORDNANCE ROAD, INTO LEOPOLD STREET, LEFT INTO MARKET ROAD AND PROCEED TO RANK95 ON MARKET ROAD.

RETURN

1.1. FROM RANK 95 IN MARKET ROAD, LEFT INTO MOORE ROAD, RIGHT INTO (M4) SOUTHERN FREEWAY, TAKE OFF RAMP RIGHT INTO M7 (EDWIN SWALES DRIVE), RIGHT INTO SARNIA ROAD (M5) TO ROSSBURGH TAXI RANK 95 AND RETURN ALONG SARNIA ROAD (M5) WHICH BECOMES MAIN ROAD, UNDERWOOD ROAD, LEFT INTO OLD MAIN ROAD, LEFT INTO MOODIE STREET, RIGHT INTO HILL STREET, LEFT INTO LINK ROAD AND PROCEED TO THE LINK ROAD TAXI RANK IN PINETOWN.

ALTERNATIVE.

1.2. FROM RANK 95 IN MARKET ROAD FOLLOW THE SAME ROUTE AS IN 1.1 UP TO THE INTERSECTION BETWEEN SARNIA AND STELLA ROAD THEN PROCEED LEFT INTO AND ALONG STELLA ROAD UNTIL ITS JUNCTION WITH SARNIA ROAD AND PROCEED TO LINK ROAD TAXI RANK AS INI.1.



LGKZNG17-2019-JUL

REGION: ALL

Application Number: APP0113801 1)

Applicant: FB MAHOMOUD 3) ID NO. 7410070118082

Association: PINETOWN TAXI OWNERS ASSOCIATION(LINKRD)

Existing Licence Holder: NOT APPLICABLE 5)

ID NO. NOT APPLICABLE

Gazette Number: LGKZNG17-2019-JUL 2)

4) **Applicant Address:** 71 SIMLA STREET SHALLCROSS 2192

Existing Licence Holder Address: NOT APPLICABLE 6)

Type of application: NEW OPERATING LICENCE 7)

Vehicle Type: MINIBUS TAXI 9)

Region: DURBAN WEST 11)

Operating Licence Number: LKNKZN0111065 8)

1 X 9-16 (SEATED) + 0 (STANDING) 10)

12.1 2206RK21004R00049630 - PINETOWN TO DURBAN

FROM LINK ROAD TAXI RANK IN PINETOWN, LEFT INTO FORD ROAD, INTO CHAPEL STREET, RIGHT INTO CROMPTON STREET, LEFT INTO UNDERWOOL ROAD ALONG BARTLETT ROAD, STAPPLETON ROAD, ENTABENI ROAD AND CARVELL ROAD TO MAIN ROAD (NS) AND PROCEED ALONG MS WHICH BECOMES SARNIA ROAD INTO UNBILO (R102), RIGHT INTO BEREA ROAD, INTO LANCERS ROAD, LEFT INTO WARWICK AVENUE, RIGHT INTO ALICE STREET, RIGHT INTO SOLDIERS WAY, LEFT INTO COMMERCIAL ROAD. LEFT INTO ALIWAL STREET, LEFT INTO ORDNANCE ROAD, INTO LEOPOLD STREET, LEFT INTO MARKET ROAD AND PROCEED TO RANK95 ON MARKET ROAD.

RETURN.

1.1. FROM RANK 95 IN MARKET ROAD, LEFT INTO MOORE ROAD, RIGHT INTO (M4) SOUTHERN FREEWAY, TAKE OFF RAMP RIGHT INTO M7 (EDWIN SWALES DRIVE), RIGHT INTO SARNIA ROAD (M5) TO ROSSBURGH TAXI RANK 95 AND RETURN ALONG SARNIA ROAD (M5) WHICH BECOMES MAIN ROAD, UNDERWOOD ROAD, LEFT INTO OLD MAIN ROAD, LEFT INTO MOODIE STREET, RIGHT INTO HILL STREET, LEFT INTO LINK ROAD AND PROCEED TO THE LINK ROAD TAXI RANK IN PINETOWN.

ALTERNATIVE.

1.2. FROM RANK 95 IN MARKET ROAD FOLLOW THE SAME ROUTE AS IN 1.1 UP TO THE INTERSECTION BETWEEN SARNIA AND STELLA ROAD THEN PROCEED LEFT INTO AND ALONG STELLA ROAD UNTIL ITS JUNCTION WITH SARNIA ROAD AND PROCEED TO LINK ROAD TAXI RANK AS INI.1.



LGKZNG17-2019-JUL

REGION: ALL

Application Number: APP0113805 1)

Applicant: PM GOVENDER 3) ID NO. 6506025134081

Association: NORTHERN SUBURBS TAXI ASSOCIATION

Existing Licence Holder: NOT APPLICABLE **ID NO.** NOT APPLICABLE 5)

Type of application: NEW OPERATING LICENCE 7)

Vehicle Type: MINIBUS 9)

11) Region: UMGUNGUNDLOVU

Gazette Number: LGKZNG17-2019-JUL 2)

Applicant Address: 4) 28 SILVER ROAD NEWHOLMES PIETERMAIRTZBURG KWA-ZULU NATAL 3200

Existing Licence Holder Address: NOT APPLICABLE 6)

Operating Licence Number: LKNKZN0122268 8)

1 X 15 (SEATED) + 0 (STANDING) 10)

12.1 22068T22068T00053102 - NORTHDALE NO.1 - DUNVERIA TO FREEDOM SQUARE TERMINAL

INBOUND: BOMBAY / REGINA TERMINUS - IN BOMBAY (KPR0004) TO FREEDOM SQUARE TERMINAL NO- CHURCH (KPC0001).

FROM BOMBAY, REGINA, SPRINGVALE, BOMBAY, CHOTA MOTALA (OLD GREYTOWN), BHAMBAHTHA (GREYTOWN), CHURCH.

OUTBOUND: FREEDOM SQUARE TERMINAL NO. OFF CHURCH (KPC0001) TO BOMBAY / REGINA TERMINUS- IN BOMBAY (KPC0001).

FROM OLD MARKET, LANGALIBALELE (LONGMARKET), MURPHY, CHURCH, BOMBAY, SPRINGVALE, REGINA, BOMBAY.

ALTERNATIVE ROUTING.

OUTBOUND: A. CHURCH, GREYTOWN, OLD GREYTOWN, BOMBAY, SPRINGVALE, REGINA, BOMBAY.

ONLY OFF-LOADING OF PASSENGERS IS PERMITTED ALONG GREYTOWN ROAD FROM MANCHESTER ROAD TO OLD GREYTOWN ROAD, AND IN

ORHRTMANN ROAD FROM MANNING AVENUE TO ECHO ROAD. SECONDARY ROUTES: ALLANDALE : KHAN – OLD GREYTOWN

AMOD : KARACHI - OLD GREYTOWN

ARTHUR

BOMBAY: BOMBAY/REGINA TERMINUS-SPRINGVALE
BOSHOFF: CHURCH-LOOP

BUTTERFLY

DECCAN : DEHLI – OLD GREYTOWN

DEHLI EAST : CHURCH – LOOP FAILSWORTH

FAILSWORTH
GINGER: OLD GREYTOWN – MANCHESTER
KARACHI
KHAN: ALLANDALE _ OLD GREYTOWN
KITTY BOYD
LONGMARKET: EAST – MURPHY
LOOP: BOSHOP -EAST
MANCHESTER
MANNING: BOSHOP – OHRTMAN
MATTISON
NAIDOO: KHAN – OLD GREYTOWN
OHRTHMANN: GREYTOWN – MANNING
OTTOS BLUFF: GREYTOWN – ROYSTON
PASTORAL: BOMAY – BOMBAY
ROSEDALE

ROSEDALE

ROYSTON: MANNING ROSEDALE SIRKHOD: KITTY BOYD – OLD GREYTOWN TRICHY: KARACHI –OLD GREYTOWN ROAD



GAZETTE LGKZNG17-2019-JUL

REGION: ALL

12.2 22067622068T00053103 - NORTHDALE N0.2 - BOMBAY TO FREEDOM SQUARE TERMINAL

INBOUND FROM:GHANDI/ MADURAI-IN MADURAI (KPR0024) TO FREEDOM SQUARE TERMINAL NO2 -OFF CHURCH (KP0001).

FROM: GHANDI, BOMBAY, CHOTA MOTALA (OLD GREYTOWN), BHAMBATHA (GREYTOWN), CHURCH.

OUTBOUND FROM: FREEDOM SQUARE TERMINAL NO 2- OFF CHURCH (KPC0001) TO GHANDI/MADURAI-IN MADURAI (KPR0024).

A CHURCH, GREYTOWN,OLD GREYTOWN, BOMBAY, GHANDI.

ONLY OFF-LOADING OF PASSENGERS PERMITTED ALONG GREYTOWN ROAD FROM MANCHESTER ROAD TO OLD GREYTOWN ROAD, AND IN OHRTMANN ROAD FROM MANNING AVENUE TO ECHO ROAD. ALONG THIS SECTION OF THE ROUTE, THE LOADING OF PASSENGERS IS NOT PERMITTED.

SECONDARY ROUTES:

SECUNDARY ROUTES:
BANGALORE: BOMBAY – JAIPUR
BOMBAY: GHANDI – SHARJAH
BOSHOP: CHURCH -LOOP
BRANDAW: BOMBAY – LOTUS
CASSIMJEE

CASSIMJEE CHETTY: BOMBAY – NULLAH EAST: CHURCH -LOOP EAST: LONGMARKET – CHURCH FAILSWORTH GAYSINGH

GHANDI : LONGMARKET – SHARJAH HARDEV JAIPUR

JEWIRIAL : BOMBAY – VEERRAPPA JHANSI

JINNAH : SHARJAH -SONO

JINNAH: SHARJAH – SONO
KRISHNAN: NULLIAH – LOTUS
LAHORE: BOMBAY – MURSORE
LONGMARKET: MURPHY – EAST
LOTUS: BOMBAY – HARDEV
MANNING: EAST - ORTHMANN
MYSORE: LAHORE – OLD GREYTOWN
NULLIAH: CHETTY – KRISHNAN
OLD GREYTOWN: BOMBAY – MYSORE
OLD GREYTOWN: MANCHESTER – NEW GREYTOWN
SAROJINI: BOMBAY – GHANDI
SHARJAH: BOMBAY – GHANDI
SONI: JINNAH – SANJEEVI



LGKZNG17-2019-JUL

REGION: ALL

12.3 22068T22068T00053104 - NORTHDALE N0.3 – BALHAMBRA WAY TO FREEDOM SQUARE TERMINAL

INBOUND: BOMBAY/SHAMROCK – IN BOMBAY (KPC0001) TO FREEDOM SQUARE TERMINAL NO2 – OFF CHURCH (KPC0001).

FROM BOMBAY, GANGEA, HIMALAYA, CACTUS, BOMBAY, BALHAMBRA, NAIDOO, CHOTA MOTALA (OLD GREYTOWN), BHAMBATHA (GREYTOWN).

OUTBOUND: FREEDOM SQUARE TERMINAL NO2 - OFF CHURCH (KPC0001) TO BOMBAY/SHAMROCK - IN BOMBAY (KPC00031).

FROM OLD MARKET, LANGALIBALELE (LONGMARKET), MURPH, CHURCH, BHAMBATHA (GREYTOWN), CHOTA MOTALA (OLD GREYTOWN), NAIDOO,

ALTERNATIVE ROUTING.

OUTBOUND.

A. CHURCH, GREYTOWN, OLD GREYTOWN.

RESTRICTIONS.

ONLY OFF-LOADING OF PASSENGERS IS PERMITTED ALONG GREYTOWN ROAD FROM MANCHESTER ROAD TO OLD GREYTOWN ROAD AND IN OHRTMANN ROAD FROM MANNING AVENUE TO ECHO ROAD. SECONDARY ROUTES:

AINTREE

ALLANDALE : KHAN – OLD GREYTOWN AMRITSAR

AMUGUSTA
AUGUSTA
BAIJOO : ALLANDALE – NAIDOO
BALHAMBRA : BOMBAY – BOMBAY
BELFORT : BOUNDARY BELFORT – FAIRBREEZE

BELFORT: BOUNDARY BELFORT – FAIRBRE BERTHA BOMBAY: BALHAMBRA – BALHAMBRA BOSHOF: CHURCH -LOOP BOUNDARY: BELFORT FAIRBREEZE DEHLI: BOMBAY MYSORE DRESDA: JUPITER –NORTHDALE PRIMARY EAST: CHURCH - LOOP EAST: LONGMARKET – CHURCH FAILSWORTH FARBREEZE EL AMINGO

FARBREEZE FLAMINGO GANGES : BOUNDARY – HILALAYA GHANDHI : BALHAMBRA – MYSORE GLADIOLA : BERTHA – LARKSPUR HEATHER

HEATHER
HIMALAYA: CACTUS FAIBREEZE
JUPITER: DRESDA - GHANDI
KHAN: ALLANDALE - OLD GREYTOWN
LARKSPUR: BERTHA GLADIOLA
LONGMARKET: MURPHY - EAST
MANNING: EAST ORTHMANN
MEDINA: AMRITSAR - BOMBAY
MYSORE
NAIDOO: KHAN - OLD GREYTOWN

NAIDOO · KHAN - OLD GREYTOWN

NAIDOO : KHAN - OLD GREYTOWN
OLD GREYTOWN : KHAN - NAIDOO
OLD GREYTOWN: MANCHESTER - GREYTOWN
PRIMROSE : BOMBAY - DAHLIA
SEAGULL : ADMIRAL - AMRITSAR
SWALLOW

TULSHI WREN.



LGKZNG17-2019-JUL

REGION: ALL

12.4 22068T22068T00053106 - NORTHDALE NO.4 - OLYMPIA WAY TO FREEDOM SQUARE TERMINAL

INBOUND FROM: REGINA/RESERVOIR- NORTHDALE PRIMARY SCHOOL (KPR0017) TO FREEDOM SQUARE TERMINAL NO2—OFF CHURCH (KPC0001).

FROM REGINA, OLYMPIA, DECCAN, BALHAMBRA, NAIDOO, CHOTA MOTALA (OLD GREYTOWN), BHAMBATHA (GREYTOWN), CHURCH.

OUTBOUND FROM: FREEDOM SQUARE TERMINAL NO2 -OFF CHURCH (KPC0001) TO REGINA/RESERVOIR - NORTHDALE PRIMARY SCHOOL

FROM OLD MARKET, LANGALIBALELE (LONGMARKET), MURPHY, CHURCH, BHAMBATHA (GREYTOWN), CHOTA MOTALA (OLD GREYTOWN), NAIDOO, BALHAMBRA, DECCAN, OLYMPIA, REGINA, RESERVOIR, RETURN REGINA.

ALTERNATIVE ROUTING

OUTBOUND

A CHURCH, NEW GREYTOWN, OLD GREYTOWN.

ONLY OFF-LOADING OF PASSENGERS PERMITTED ALONG GREYTOWN ROAD FROM MANCHESTER ROAD TO OLD GREYTOWN ROAD, AND IN OHRTMAN ROAD FROM MANNING AVENUE TO ECHO ROAD. ALONG THIS SECTION OF THE ROUTE, THE LOADING OF PASSENGERS IS NOT

DERTIMAN ROAD FROM MANNING AVEI PERMITTED. SECONDARY ROUTES: ALLANDALE: KHAN – OLD GREYTOWN BAIJOO: ALLANDALE – NAIDOO BOSHOP: CHURCH LOOP

GOSHOP: CHURCH LOOP
CORA: DECCAN _ LORNELIA
DAPHINE
DECCAN : JUDITH - OLYMPIA
DRESDA : MARION OLYMPIA
EAST: CHURCH _ LOOP
EAST : LONGMARKET _ CHURCH
FAILSWORTH
JUDITH

KHAN : LONGMARKET _ CHURCH
OLD GREYTOWN: MANCHESTER -NEW GREYTOWN
MANNING: EAST - ORTHMANN

LONGMARKET : MURPHY - EAST LORNELIA

MAINING: EAST ORTHMANN

MARION MARTHA : MINERVA- MINERVA

MINERVA MYSORE : OLD GREYTOWN TULSHI NAIDOO : KHAN - OLD GREYTOWN

NERINA

OLD GREYTOWN : KHAN – BALHAMBRA

OLD GREYTOWN: MANCHESTER – NEW GREYTOWN REGINA: RESEVIOR – KNOLL TULSHI.



LGKZNG17-2019-JUL

REGION: ALL

12.5 22068T22068T00053107 - NORTHDALE NO.5 – NEWHOLME WAY TO FREEDOM SQUARE TERMINAL

INBOUND: MARS/PLUTO (KPR0016) TO FREEDOM SQUARE TERMINAL NO2 – OFF CHURCH (KPC0001)

FROM MARS, BOMBAY, NEWHOLME, BALHAMBRA, NAIDOO, CHOTA MOTALA (OLD GREYTOWN), CHURCH.

OUTBOUND: FREEDOM SQUARE TERMINAL NO2 - OFF CHURCH (KPC0001) TO MARS/PLUTO (KPX0016)

FROM OLD MARKET, LANGALIBALELE (LONGMARKET), MURPH, CHURCH, BHAMBATHA (GREYTOWN), CHOTA MOTALA (OLD GREYTOWN), NADIOO, BALHAMBRA, NEWHOLME, BOMBAT, BOMBAY, MARS.

ALTERNATIVE ROUTINGS.

OUTBOUND: A. CHURCH, GREYTOWN, OLD GREYTOWN.

ONLY OFF-LOADING OF PASSENGERS IS PERMITTED ALONG GREYTOWN ROAD FROM MANCHERSTER ROAD TO OLD GREYTOWN ROAD AND IN OHRTMANN ROAD FROM MANNING AVENUE TO ECHO ROAD.

SECONDARY ROUTES:
ALLANDALE; KHAN –OLD GREYTOWN
PLUTO: MARS – TAURUS
BAIJOO: ALLANDALE: NAIDOO
BANGALORE: BALBAMBRA – STELLA
BEREA: BALHAMBRA – STELLA
BOMBAY: KINGSTON – NEWHOLME
BOSHOF: CHURCH - LOOP
CYPRUS
DECCAN: HELENA – KINGSTON
EAST: CHURCH -LOOP
EAST: LONGMARKET: CHURCH
FAILWORTH

EAST: LONGMARKET: CHURCH
FAILWORTH
FIRWOOD: CRESTA – SILVER
HELENA: DECCAN SILVER
KANPUR
KHAN: ALLANDALE – OLD GREYTOWN
KINGSTON
OLD GREYTOWN: MANCHESTER – LOOP
MAINING: EAST - ORTHMANN
LONGMARKET: MURPHY – EAST
LUCIA: MARTHA – BOMBAY
LUCKNOW
MAGPIE

MAGPIE MAINING: EAST -ORTHMANN MARS MARTHA : LUCIA – TULSHI NUSFAIRO

MUSERVA: MARTHA - MARTHA MYSORE : OLD GREYTOWN - TULSHI NAIDOO : KHAN - OLD GREYTOWN NEWHOLME : BOMBAY SILVER OLD GREYTOWN : KHAN - NAIDOO

OLD GEYTOWN: MANCHESTER - NEW GREYTOWN

PANSY

REGINA : MAGPIE - MARS SILVER

STELLA TAURUS TULSHI VALDA.



LGKZNG17-2019-JUL

REGION: ALL

12.6 22068T22068T00053108 - NORTHDALE NO.6 - KHAN ROAD TO FREEDOM SQUARE TERMINAL

FROM: REGINA / SPRINGVALE – IN REGINA (KPR0030) TO FREEDOM SQUARE TERMINAL NO2-OFF CHURCH (KPC0001).

FROM: REGINA, KHAN, CHOTA MOTALA (OLD GREYTOWN), BHAMBATHA (GREYTOWN), CHURCH.

OUTBOUND: FROM FREEDOM SQUARE TERMINAL NO2 -OFF CHURCH (KPC0001) TO MARS/PLUTO (KPR0016).

FROM: OLD MARKET, LANGALIBALELE LONGMARKET), MURPHY, CHURCH, BHAMBATHA (GREYTOWN), CHOTA MOTALA (OLD GREYTOWN), KHAN, REGINA.

ALTRNATIVE ROUTINGS

OUTBOUND

A. CHURCH, NEW GREYTOWN, ROAD, OLD GREYTOWN.

ONLY OFF-LOADING OF PASSENGERS PERMITTED ALONG GREYTOWN ROAD FROM MANCHESTER ROAD TO OLD GREYTOWN ROAD, AND IN OHRTMANN ROAD FROM MANNING AVENUE TO ECHO ROAD. ALONG THIS SECTION OF THE ROUTE, THE LOADING OF PASSENGERS IS NOT PERMITTED.

SPECIAL ROUTES:

AGNES AKBAR

AKBAR
ALLANDALE: KHAN – OLD GREYTOWN
AURORA
BAIJOO: ALLANDALE – OLD GREYTOWN
BOSHOP: CHURCH – LOOP
EAST: CHURCH – LOOP
EAST: LONGMARKET – CHURCH
FAILSWORTH
FIRWOOD: KHAN – NEHRU
VIANNAL I ANDALE = OLD CREYTOWN

I - IKWOOD: KHAN - NEHRU
KHAN: ALLANDALE - OLD GREYTOWN
LONGMARKET: MURPH EAST
MAINNING: EAST - ORTHMANN
MATTISON: HKAN OLD GREYTOWN
NAIDOO: KHAN - OLD GREYTOWN
NEWHOLME: AGNES - TANJORE
OLD GREYTOWN: MANCHESTER - NEW GREYTOWN
REGINA; KHAN -KNOLL
SHAI F

SHALE SPRINGVALE: KHAN – MATTISON

UNION.



LGKZNG17-2019-JUL

REGION: ALL

Application Number: APP0113816 1)

Applicant: FA ZWANE 3) ID NO. 7007056123084

Association: NTUZUMA TAXI ASSOCIATION

Existing Licence Holder: EL MSIMANGA 5)

ID NO. 6901285351089

Gazette Number: LGKZNG17-2019-JUL 2)

4) Applicant Address H875 UPHAHANE RD NTUZUMA

4359 **Existing Licence Holder Address:**

G 607 MTATHELI RD NTUZUMA KWAZULU NATAL 4359

Operating Licence Number: LGKZN1403002083 8)

1 X 15 (SEATED) + 0 (STANDING) 10)

Type of application: NORMAL TRANSFER 7) Vehicle Type: MINIBUS 9)

11) Region: GREATER NORTH

12.1 2206MY2206SA00049298 - NTUZUMA TO PHOENIX (UMHI ANGA)

> FROM THE STARTING POINT (ITHENDELE DRIVE TAXI RANK)NEAR KWANOZAZA SHOPPING CENTRE ALONG ANY OF THE INNER CIRCLE ROUTESI TO 4 WITHIN NTUZUMA TOWNSHIP ALONG ITHENDELE DRIVE LEFT INTO NTUZUMA ACCESS ROAD INTO INDUSTRIAL PARK ROAD LEFT INTO PHOENIX HIGHWAY RIGHT INTO INTO M41 LEFT INTO UMHLANGA ROCKS DRIVE INTO LIGHTHOUSE ROAD LEFT INTO TANAGER WAY RIGHT INTO LAGOON DRIVE RIGHT INTO LIGHT HOUSE ROAD LEFT INTO AN ON RAMP TO THE M4 RIGHT INTO ARGYLE ROAD LEFT INTO UMGENI ROAD LEFT INTO UMGENI ROAD ND PROCEED TO THE RANK (S) AS PER ANY OF THE ROUTES (1.1 TO 1.5) ALTERNATIVE ROUTE ALONG THE №5 LEFT INTO THE № RIGHT INTO THE M41 AND PROCEED AS PER THE ABOVE ROUTE.

6)

12.2 2206S92206MY00049300 - KWAMASHU TO NTUZUMA

FROM KWAMASHU MAIN TAXI RANK ON MALANDELA ROAD, INTO BHEJANE ROAD, LEFT INTO NYALA ROAD, INTO ITHENDELE DRIVE AND PROCEED TO THE INNER CIRCLE ROUTES WITHIN NTUZUMA AND TO THE RANK ON ITHENDELE DRIVE NEAR BHEKUZULU DRIVE.
6.1.1 ALTERNATIVE ROUTE
FROM KWAMASHU MAIN TAXI RANK ON MALANDELA ROAD, INTO BHEJANE ROAD, LEFT INTO NYALA ROAD, INTO UNDIYAZANA GROVE, INTO INGCEBO DRIVE, RIGHT INTO IBHUCU DRIVE, RIGHT INTO UMBHALANE, RIGHT INTO IHOBHE AVENUE, LEFT INTO ITHENDELE DRIVE AND PROCEED TO THE INNER CIRCLE ROUTES WITHIN NTUZUMA TAKE-OUT AND TO THE END POINT ON ITHENDELE DRIVE NEAR BHEKUZULU DROVE.

THE INNER CIRCLE ROUTES WITHIN NTUZUMA TAKE-OUT AND TO THE END POINT ON ITHENDELE DRIVE NEAR BHEKUZULU DROVE.
6.2. BESTER'S TAXI RANK TO NTUZUMA
FROM BESTER'S TAXI RANK, LEFT INTO NTUZUMA ACCESS ROAD, RIGHT INTO ITHENDELE DRIVE AND PROCEED TO ANY OF THE INNER CIRCLE
ROUTE(S) 1 TO 4 ABOVE, AND TO THE END POINT ON ITHENDELE DRIVE AND BHEKUZULU DRIVE TAXI RANK.
6.3. KWAMASHU CROSSROADS TO NTUZUMA
FROM KWAMASHU CROSSROADS TAXI RANK, LEFT INTO MALANDELA ROAD, LEFT INTO KWAMASHU HIGHWAY (N25), LEFT INTO NTUZUMA ACCESS
ROAD, RIGHT INTO ITHENDELE DRIVE AND PROCEED TO ANY OF THE INNER CIRCLE ROUTE(S)1 TO 4 ABOVE, UNTIL THE END POINT ON ITHENDELE
NEAR BHEKUZULU DRIVE TAXI RANK.

12.3 2206MY21004R00049295 - NTUZUMA TO DURBAN

FROM ITHENDELE DRIVE TAXI RANK NEAR KWANOZAZA SHOPPING CENTRE ALONG ANY OF ROUTES (S)1 TO 4 ABOVE INTO NTUZUMA ACESS ROAD RIGHT INTO KWAMASHU HIGHWAY (M25) INTO NORTH COAST ROAD INTO UMGENI ROAD (PROCEED TO SOLDIER'S WAY AND TO SOLDIER'S WAY TAXI RANK OR RIGHT INTO LEOPOLD STREET RIGHT INTO WARWICK AVENUE INTO CENTENARY ROAD AND PROCEED TO CENTENARY ROAD TAXI RANK.

FROM ITHENDELE DRIVE TAXI RANK NEAR KWANOZAZA SHOPPING CENTRE ALONG ANY OF THE INNER CIRCLE ROUTES WITHIN NTUZUMA AS PER ROUTES 1 TO 4 ABOVE INTO KWAMASHU HIGHWAY (M25) RIGHT INTO THE N2 LEFT INTO INANDA ROAD (M21) INTO SEA COW LAKE ROAD RIGHT INTO NORTH COAST ROAD AND PROCEED TO THE END POINTS AS IN1.1 ABOVE.

FROM THE STATING POINT IN 1.1 ABOVE INTO KWAMASHU HIGHWAY (M25 RIGHT INTO THE N2 LEFT INTO INANDA ROAD (M21) OFF RAMP LEFT INTO UMGENI ROAD (M19) ALONG UMGENI ROAD AND PROCEED TO THE END POINTS AS IN 1.1

FROM THE STARTING POINT IN 1.1 ABOVE INTO KWAMASHU HIGHWAY RIGHT INTO THE № ALONG THE № LEFT INTO THE № ALONG THE № DUTCH ROAD (LEFT INTO CENTENARY ROAD AND PROCEED TO CENTENARY ROAD TAXI RANK OR INTO ALICE STREET RIGHT INTO SOLDIER'S WAY AND PROCEED TO SOLDIER'S WAY TAXI RANK.

FROM THE STARTING POINT IN 1.1 ABOVE INTO KWAMASHU HIGHWAY (M25) INTO NORTH COAST ROAD INTO UMGENI ROAD LEFT INTO ARGYLE ROAD RIGHT INTO BRICKHILL ROAD INTO POINT ROAD RIGHT INTO BAY TERRACE RIGHT INTO STANGER STREET LEFT INTO ORDNANCE ROAD LEFT INTO SOLDIER'S WAY RIGHT INTO QUEEN STREET RIGHT INTO FIELD STREET AND PROCEED TO SOLDIER'S WAY TAXI RANK OR INTO LEOPOLD STREET RIGHT INTO WARWICK AVENUE INTO CENTENARY ROAD AND PROCEED TO CENTENARY ROAD TAXI RANK

12.4 2206MY2206RK00049296 - NTUZUMA TO PINETOWN

FROM THE STARTING POINT ON ITHENDELE DRIVE NEAR KWANOZAZA SHOPPING CENTRE ALONG ANY OF THE INNER CIRCLE ROUTES1 TO 4 WITHIN NTUZUMA TOWNSHIP ALONG ITHENDELE DRIVE LEFT INTO NTUZUMA ACCEDD ROAD RIGHT INTO KWAMASHU HIGHWAY (\$25) TURN RIGHT INTO THE N2 ALONG THE N2 LEFT INTO INANDA ROAD (\$21) OFF RAMP RIGHT INTO UMGENI ROAD (\$19) INTO ST JOHNS AVENUE RIGHT INTO OLD MAIN ROAD LEFT INTO MOODIE STREET RIGHT INTO HILL STREET AND PROCEED TO THE END POINT ON HILL STREET.

AND FROM THE STARTING POINT ABOVE ALONG THE ROUTES INDICATED ABOVE RIGHT INTO THE 12 ALONG THE 12 INTO THE 13 INTO THE M13 RIGHT INTO OLD MAIN ROAD RIGHT INTO MOODIE STREET RIGHT INTO HILL STREET AND PROCEED TO THE END POINT ON HILL STREET.

AND
FROM THE STARTING POINT ABOVE ALONG THE ROUTES INDICATED ABOVE RIGHT INTO UMGENI ROAD (M9) ALONG THE M19 RIGHT INTO OTTO
VOLEK ROAD LEFT INTO SHEPSTONE ROAD LEFT INTO REGENT STREET RIGHT INTO CHELSEA AVENUE LEFT INTO CHELSEA AVENUE LEFT INTO
SECOM ROAD RIGHT INTO OLD MAIN ROAD RIGHT INTO TRAFFORD ROAD LEFT INTO HILLCLIMB ROAD LEFT INTO KYALAMI ROAD INTO CIRCUIT ROAD
LEFT INTO MALCOLM ROAD LEFT INTO ALBERT ROAD LEFT INTO ALEXANDER ROAD LEFT INTO OLD MAIN ROAD RIGHT INTO MOODIE STREET RIGHT

12.5 2206MY2206U200049297 - NTUZUMA TO VERULAM

FROM THE STARTING POINT (ITHENDELE DRIVE TAXI RANK) NEAR KWANOZAZA SHOPPING CENTRE ALONG ANY OF THE INNER CIRCLE ROUTES WITHIN NTUZUMA TOWNSHIP ALONG ITHENDELE DRIVE LEFT INTO NTUZUMA ACCESS ROAD RIGHT INTO KWAMASHU HIGHWAY (N25) ALONG THE M25 LEFT INTO R102 PASS WHITE HOUSE SHOPPING CENTRE ALONG R102 RIGHT INTO WICK STREET LEFT INTO IRELAND STREET AND PROCEED TO AN APPROVED TAXI RANK ON IRELAND STREET.

ALTERNATIVE ROUTE ALONG THE SAME ROUTE ABOVE INTO NTUZUMA ACCESS ROAD INTO INDUSTRIAL PARK ROAD LEFT INTO PHOENIX HIGHWAY LEFT INTO R02 AND PROCEED TO VERULAM AS PER THE ABOVE ROUTE

RESTRICTION: NO PICKING UP OF PASSENGERS ON PHOENIX HIGHWAY



LGKZNG17-2019-JUL

REGION: ALL

12.6 21004R2206MY00049299 - DURBAN TO NTUZUMA

FROM SOLDIER'S WAY TAXI RANK RIGHT INTO FIELD STREET INTO ALBERT STREET INTO UMGENI ROAD INTO NORTH COAST ROAD INTO KWAMASHU HIGHWAY (M25) LEFT INTO NTUZUMA ACCESS ROAD ALONG NTUZUMA ACCESS ROAD RIGHT INTO ITHENDELE DRIVE AND PROCEED TO NTUZUMA ALONG ANY OF THE INNER CIRLE ROUTES WITHIN NTUZUMA.

FROM CENTENARY ROAD TAXI RANK RIGHT INTO MARKET ROAD LEFT INTO ALICE STREET LEFT INTO ALBERT STREET INTO UMGENI ROAD INTO NORTH COAST ROAD INTO KWAMASHU HIGHWAY (M25) AND PROCEED TO THE END POINT ALONG ROUTES IN5.1 ABOVE.

FROM SOLDIER'S WAY TAXI RANK RIGHT INTO FIELD STREET LEFT INTO LEOPOLD STREET INTO CANONGATE ROAD OR FROM CENTENARY ROAD TAXI RANK RIGHT INTO MARKET ROAD RIGHT INTO LEOPOLD STREET INTO CANONGATE ROAD INTO THE WESTERN FREEWAY (NS) INTO THE N2 LEFT INTO KWAMASHU HIGHWAY (N25) AND PROCEED TO THE END POINT ALONG ROUTES IN5.1 ABOVE.



LGKZNG17-2019-JUL

REGION: ALL

Application Number: APP0113823 1)

3) Applicant: MK SHOZI ID NO. 6308025716086

5)

7)

Association: UMZUMBE TAXI OWNERS ASSOCIATION

Gazette Number: LGKZNG17-2019-JUL 2)

4) Applicant Address: O BOX 32134 **UMZUMBE**

Existing Licence Holder Address: 6)

NOT APPLICABLE

ID NO. NOT APPLICABLE

Existing Licence Holder: NOT APPLICABLE

Type of application: NEW OPERATING LICENCE

Operating Licence Number: NOTAVAILABLE 8)

1 X 13 (SEATED) + 0 (STANDING) 10)

Vehicle Type: MINIBUS 9) 11) Region: UGU-OGWINI

22063U22063V00165427 - UMZUMBE TO HIBBERDENE 12.1

EXIT 2 TO HIBBERDENE

FROM UMZUMBE TAXI RANK TO ALL VILLAGES WITHIN UMZUMBE, NAMES OF THE VILLAGES: KWAHLONGWA FAIRVIEW,
MORRISION,MSWILILI,PEAK,STORE,ODEKE,MAGOG,QWABE,MAHLAHLANE,KWAMDAKA,TRIBIAL COURT,COMMUNITY HALL,KWAMADLALA, PICK AND
DROP PASSENGERS AND EXIST TO DIFFERENT DESTINATION.PROCEED WITH DI50 PASSING FAIRVIEW MISSION, TURN LEFT JOINING M4 TO DURBAN PROCEED STRAIGHT INTO BROOK STREET RANK NO 90. OFFLOAD AND LOAD PASSENGERS AND RETURN TO UMZUMBE RANK IN REVERSE OERDER

22063U22066V10165435 - UMZUMBE TO UMZINTO 12.2

EXIT 4 TO UMZINTO
FROM UMZUMBE TAXI RANK TO ALL VILLAGES WITHIN UMZUMBE, NAMES OF THE VILLAGES: KWAHLONGWA FAIRVIEW, MORRISION,
MSWILILI,PEAK,STORE,ODEKE,MAGOG,QWABE,MAHLAHLANE,KWAAMDAKA,TRIBIAL COURT,COMMUNITY HALL,KWAMADLALA, PICK AND DROP
PASSENGERS AND EXIST TO DIFFERENT DESTINATION.PROCEED WITHIN DI5D PASSING FAIRVIEW MISSION TURN LEFT JOINING RI02 PROCEED
STRAIGHT WITH R102 TURN RIGHT JOINING FREEWAY IN NORTH,TURN LEFT UMZINTO NORTH R612,TURN LEFT INTO R612. UMZINTO NRTH PROCEED
WITH R612, RIGHT INTO UMZINTO PASS SET OF ROBOTS TURN RIGHT INTO MAIN ROAD, RIGHT INTO UMZINTO TAXI RANK DROP OFF LOAD RETURN TO THE UMZUMBE ON THE SAME ROUTE.

12.3 22063U22067A00165443 - UMZUMBE TO PORT SHEPSTONE

EXIT 5 TO PORT SHEPSTONE

FROM UMZUMBE TAXI RANK TO ALL VILLAGES WITHIN UMZUMBE, NAMES OF THE VILLAGES: KWAHLONGWA FAIRVIEW, MORRISION, MSWILILI,PEAK,STORE,ODEKE,MAGOG,QWABE,MAHLAHLANE,KWAAMDAKA,TRIBIAL COURT,COMMUNITY HALL,KWAMADLALA, PICK AND DROP PASSENGERS AND EXIST TO DIFFERENT DESTINATION.PROCEED WITH DI50 PASSING FAIRVIEW MISSION TURN RIGHT JOINING RI02 PROCEED STRAIGHT,ROBOT TURN RIGHT IMMEDIATE LEFT,RIGHT STRAIGHT TO THE TAXI RANK OFF LOAD AND BACK TO UMZUMBE.

12.4 22063U22067A00165445 - UMZUMBE TO PORT SHEPSTONE

EXIT 7 TO PORT SHEPSTONE

EXIT 7 TO PORT SHEPSTONE
FROM UMZUMBE TAXI RANK TO ALL VILLAGES WITHIN UMZUMBE, NAMES OF THE VILLAGES: KWAHLONGWA FAIRVIEW, MORRISION,
MSWILILI,PEAK,STORE,ODEKE,MAGOG,QWABE,MAHLAHLANE,KWAAMDAKA,TRIBIAL COURT,COMMUNITY HALL,KWAMADLALA, PICK AND DROP
PASSENGERS AND EXIST TO DIFFERENT DESTINATION.QWABE PROCEED WITH DI95 PASS ASSISI CLINIC STRAIGHT TO OSHABENI AND TAKE RIGHT
TURN TO BATSTONES DRIFT CROSS UMZIMKHULU BRIDGE TURN LEFT TO SUGSRMILL ROAD AND JOIN NELSON MANDELA DRIVE AND PROCEED TO PORT SHEPSTONE TAXI RANK

12.5 22063U22067A00165459 - UMZUMBE QWABE TO PORT SHEPSTONE

ALTERNATIVE EXIT.
FROM UMZUMBE, QWABE TO PORT SHEPSTONEFROM UMZUMBE TAXI RANK TO ALL VILLAGES WITHIN UMZUMBE, NAMES OF THE VILLAGES:
KWAHLONGWA FAIRVIEW, MORRISION, MSWILIL,PEAK,STORE,ODEKE,MAGOG,QWABE,MAHLAHLANE,KWAAMDAKA,TRIBIAL COURT,COMMUNITY
HALL,KWAMADLALA, PICK AND DROP PASSENGERS AND EXIST TO DIFFERENT DESTINATION, PROCEED WITH 195 RIGHT TO LOISIANA ROAD
PROCEED LOUISIANA INTERSECTION CROSS ST FAITS ROAD TO BATSTONES DRIFT ROAD UMZIMKHULU BRIDGE LEFT TO SUGARMILL ROAD AND JOIN NELSON MANDELA DRIVE AND PROCEED TO PORT SHEPSTONE

12.6 22063U2206LS10165425 - UMZUMBE TO DURBAN

EXIT 1 TO DURBAN:
FROM UMZUMBE TAXI RANK TO ALL VILLAGES WITHIN UMZUMBE, NAMES OF THE VILLAGES: KWAHLONGWA FAIRVIEW, MORRISION,
MSWILILI,PEAK,STORE,ODEKE,MAGOG,QWABE,MAHLAHLANE,KWAAMDAKA,TRIBIAL COURT,COMMUNITY HALL,KWAMADLALA, PICK AND DROP
PASSENGERS AND EXIST TO DIFFERENT DESTINATION.PROCEED TO DI50 PASSING FAIRVIEW MISSION,TURN LEFT JOINING R102 PROCEED WITH
R102 TURN RIGHT JOINING FREEWAY N2 NORTH,TURN LEFT EXIT 51 JOINING M4 TO DURBAN PROCEED STRAIGHT INTO BROOK STREET RANK NO 9 OFF LOAD AND LOAD PASSENGERS AND RETURN TO UMZUMBE RANK REVERSE ORDER.

12.7 22063U2206LS10165446 - UMZUMBE TO DURBAN AND WEMA

ALTERNATIVE EXIT.
FROM UMZUMBE JOINING FREEWAY TO DURBAN AND WEMAFROM UMZUMBE TAXI RANK TO ALL VILLAGES WITHIN UMZUMBE, NAMES OF THE VILLAGES: KWAHLONGWA FAIRVIEW, MORRISION, MSWILILI,PEAK,STORE,ODEKE,MAGOG,QWABE,MAHLAHLANE,KWAAMDAKA,TRIBIAL COURT,COMMUNITY HALL,KWAMADLALA, PICK AND DROP PASSENGERS AND EXIST TO DIFFERENT DESTINATION.PROCEED WITH 1995, RIGHT LOISIANA ROAD PROCEED WITH LOISIANA INTERSECTION TURN LEFT, IMMEDIATE LEFT INTO FREEWAY 12 NORTH PASS TOLLGATE CALLED UMTENTWENI JOIN FREEWAY 12 AND PROCEED TO NORMAL DESCRIPTION TO DURBAN AND WEMA.

12.8 22063U220B5600165434 - UMZUMBE TO MAGISTRATE COURT

EXIT 3 TO MAGISTRATE COURT

EXIT 3 TO MAGISTRATE COURT
FROM UMZUMBE TAXI RANK TO ALL VILLAGES WITHIN UMZUMBE, NAMES OF THE VILLAGES: KWAHLONGWA FAIRVIEW, MORRISION,
MSWILILI,PEAK,STORE,ODEKE,MAGOG,QWABE,MAHLAHLANE,KWAAMDAKA,TRIBIAL COURT,COMMUNITY HALL,KWAMADLALA, PICK AND DROP
PASSENGERS AND EXIST TO DIFFERENT DESTINATION.PROCEED WITH DI50,PASSING FAIRIEW MISSION TURN LEFT JOINING R102,ISIPHOFU ROAD TURN LEFT OR RIGHT INTO MAGISTRATE COURT DROP, PICK AND RETURN IN REVERSE TO UMZUMBE.



LGKZNG17-2019-JUL

REGION: ALL

12.9 22063U220B5700165444 - UMZUMBE TO WEMA

EXIT 6 TO WEMA
FROM UMZUMBE TAXI RANK TO ALL VILLAGES WITHIN UMZUMBE, NAMES OF THE VILLAGES: KWAHLONGWA FAIRVIEW, MORRISION,
MSWILILI,PEAK,STORE,ODEKE,MAGOS,QWABE,MAHLAHLANE,KWAAMDAKA,TRIBIAL COURT,COMMUNITY HALL,KWAMADLALA, PICK AND DROP
PASSENGERS AND EXIST TO DIFFERENT DESTINATION.PROCEED WITH DISO PASSING FAIRVIEW MISSION TURN LEFT JOINING RIO2 PROCEED WITH
R102,TURN RIGHT JOINING FREEWAY N2 NORTH, PROCEED STRAIGHT TURN AT ISIPINGO LEFT TO JOYNER ROAD AND AT INTERSECTION TURN LEFT
INTO WEMA TAXI RANK OFFLOAD AND LOAD BACK TO UMZUMBE.



LGKZNG17-2019-JUL

REGION: ALL

Application Number: APP0113831 1)

Applicant: SIMPHIWE CEBEKHULU 3) ID NO. 9512120825083

Association: NOT AVAILABLE

Existing Licence Holder: NOT APPLICABLE 5)

ID NO. NOT APPLICABLE

Type of application: NEW OPERATING LICENCE 7)

Vehicle Type: OTHER 9)

Region: UTHUKELA 11)

Gazette Number: LGKZNG17-2019-JUL 2)

4) Applicant Address: P O BOX 2920 O BOX 2920 WASBANK 3370

Existing Licence Holder Address: 6) NOT APPLICABLE

Operating Licence Number: NOTAVAILABLE 8)

1 X 30 (SEATED) + 0 (STANDING) 10)

12.1

KZPRERC2790317 - SCHOLARS AND THEIR PERSONAL EFFECTS:
45H1 ENKUNZI (EMASOTSHENI) TO BOSCHKLOOF C SCHOOL
STARTING FROM HOUSE NUMBER 45H1 ENKUNZI(EMASOTSHENI) TURN RIGHT JOIN COLLIDING PASS ROAD PROCEED STRAIGHT WITH CALLING PASS
TO CROSS ROAD WHICH ISR602 PROCEED STRAIGHT WITH D107 TURN RIGHT JOINING D2397 PICK 1 KID KWA BUTHELEZI PROCEED STRAIGHT PICK 1
AT DUTCH CHURCH PROCEED STRAIGHT WITH D2397 TURN LEFT JOIN R602 PROCEED WITH R602 PICK 2 KIDS KWA MSELEKU PROCEED STRAIGHT
AND TURN RIGHT JOIN D2404 PROCEED STRAIGHT AND PICK 7 KIDS KWA DLAMINI PROCEED STRAIGHT WITH D2404 TO THE CIRCLE AND 3 KID KWA
SKHAKHANE PROCEED STRAIGHT WITH D2404 TO JOIN R602 TURN LEFT PROCEED AND TURN LEFT AGAIN JOIN COLLING PASS AT MERANI AND PICKS
KIDS PROCEED STRAIGHT WITH COLLING PASS ROADS EMASOTSHENI PICK 11 KIDS PROCEED STRAIGHT TURN RIGHT JOIN MARIA RATSCHITZ ROAD
TO DROP AT THEIR SCHOOL (BOSCHKLOOF C SCHOOL) PARK THE VEHICLE OUTSIDE THE SCHOOL PREMISES WAITING FOR THE SCHOOL OUT AT
14:30PM RETURN THE SAME ROUTE IN REVERSE.



LGKZNG17-2019-JUL

REGION: ALL

Application Number: APP0113839 1)

Applicant: PK ZAKWE 3) ID NO. 7602270437086

Association: KWAGCINA TABLE MOUNTAIN TAXI ASSOCIATION

Existing Licence Holder: NOT APPLICABLE 5) **ID NO. NOT APPLICABLE**

Type of application: NEW OPERATING LICENCE 7)

Vehicle Type: MINIBUS TAXI 9)

Region: UMGUNGUNDLOVU 11)

Gazette Number: LGKZNG17-2019-JUL 2)

Applicant Address: 4) CUMBERWOOD 3225

Existing Licence Holder Address: NOT APPLICABLE 6)

Operating Licence Number: LGKZN0403000032 8)

1 X 9-16 (SEATED) + 0 (STANDING) 10)

12.1 22068T22068T00055658 - KWAGCINA TO PIETERMARITZBURG.

1.FROM APPROVED TAXI RANK AT KWAGCINA WE PICK AND, DROP, FROM MAQONGQO STORE TURN RIGHT VIA NONZILA AND MPISEMHLOPHE TO RETURN TO MAQONGQO STORE, PICK AND DROP GO STRAIGHT TO WARTBURG CROSS, TURN LEFT PICK AND DROP TILL L. C. M. FACTORY, EASTWOOD DROP.

EASTWOOD BOOP.

TURN RIGHT ON MANNING AVE ROAD GO STRAIGHT PICK AND DROP TURN LEFT TO ORTMAN ROAD (M20) PICK AND DROP, CROSS FREE WAY, TURN RIGHT TO ECHO ROAD PICK AND DROP JOIN EAST STREET ON THE CIRCLE STRAIGHT, TURN LEFT TO LOOP STREET, TURN RIGHT TO RETIEF STREET ON THE CROSS BOSHOP STREET TO MARKET SQUARE TURN RIGHT TO OTTO STREET AND TURN LEFT TO PIETERMARITZ STREET CROSS COMMERCIAL STREET, CHAPEL AND TURN RIGHT BY WEST STREET, RETURN BY BERG STREET PICK AND DROP CROSS CHAPEL, COMMERCIAL, BOSHOP STREET, RETIEF STREET PICK AND DROP CROSS EAST STREET STRAIGHT TO RANK NO5 AND RETURN.

2)



GAZETTE

LGKZNG17-2019-JUL

REGION: ALL

1) Application Number: APP0113840

3) Applicant: PK ZAKWE ID NO. 7602270437086

Association: KWAGCINA TABLE MOUNTAIN TAXI ASSOCIATION

5) Existing Licence Holder: NOT APPLICABLE ID NO. NOT APPLICABLE

7) Type of application: NEW OPERATING LICENCE

9) Vehicle Type: MINIBUS TAXI

11) Region: UMGUNGUNDLOVU

4) Applicant Address: PO BOX8485

CUMBERWOOD 3604

6) Existing Licence Holder Address: NOT APPLICABLE

8) Operating Licence Number: LGKZN0403000600

Gazette Number: LGKZNG17-2019-JUL

10) 1 X 9-16 (SEATED) + 0 (STANDING)

12.1 | 22068T22068T00055658 - KWAGCINA TO PIETERMARITZBURG.

1.FROM APPROVED TAXI RANK AT KWAGCINA WE PICK AND, DROP, FROM MAQONGQO STORE TURN RIGHT VIA NONZILA AND MPISEMHLOPHE TO RETURN TO MAQONGQO STORE, PICK AND DROP GO STRAIGHT TO WARTBURG CROSS, TURN LEFT PICK AND DROP TILL L. C. M. FACTORY, EASTWOOD DROP.

EAST WOULD DROP.

TURN RIGHT ON MANNING AVE ROAD GO STRAIGHT PICK AND DROP TURN LEFT TO ORTMAN ROAD (M20) PICK AND DROP, CROSS FREE WAY, TURN RIGHT TO ECHO ROAD PICK AND DROP JOIN EAST STREET ON THE CIRCLE STRAIGHT, TURN LEFT TO LOOP STREET, TURN RIGHT TO RETIEF STREET ON THE CROSS BOSHOP STREET TO MARKET SQUARE TURN RIGHT TO OTTO STREET AND TURN LEFT TO PIETERMARITZ STREET CROSS COMMERCIAL STREET, CHAPEL AND TURN RIGHT BY WEST STREET, RETURN BY BERG STREET PICK AND DROP CROSS CHAPEL, COMMERCIAL, BOSHOP STREET, RETIEF STREET PICK AND DROP CROSS EAST STREET STRAIGHT TO RANK NOS AND RETURN.



LGKZNG17-2019-JUL

REGION: ALL

Application Number: APP0113841 1)

Applicant: TG HLATSHWAYO ID NO. 5906105371085 Association: NOT AVAILABLE 3)

Existing Licence Holder: NOT APPLICABLE **ID NO.** NOT APPLICABLE 5)

Type of application: NEW OPERATING LICENCE 7)

Vehicle Type: MOTORCAR 9)

Region: UTHUKELA 11)

Gazette Number: LGKZNG17-2019-JUL 2)

Applicant Address: P.O BOX 562 DUNDEE 4) 3000

Existing Licence Holder Address: NOT APPLICABLE 6)

Operating Licence Number: NOTAVAILABLE 8)

1 X 4 (SEATED) + 0 (STANDING) 10)

KZPRERC2790366 - FROM CHARLIES SUPERSPAR DUNDEE TO POINTS WITHIN A RADIUS OF 50 KILOMETER RADIUS DIRECT AND RETURN. 12.1



LGKZNG17-2019-JUL

REGION: ALL

Application Number: APP0113844 1)

Applicant: NC MAKHUBO 3) ID NO. 8009205348082

Association: UMLAZI NORTH TAXI OWNERS ASSOCIATION

Existing Licence Holder: ZC MAKHUBO 5)

ID NO. 5605305764087

Gazette Number: LGKZNG17-2019-JUL 2)

4) Applicant Address:

BB1371 UMLAZI 4066

Existing Licence Holder Address: 6)

BB1371 UMLAZI T/SHIP UMLAZI, DURBAN KWAZULU NATAL

4031

Type of application: RENEWAL AND NORMAL TRANSFER 7)

Vehicle Type: MINIBUS 9)

- Operating Licence Number: LGKZN1203000291 8)
- 1 X 15 (SEATED) + 0 (STANDING) 10)

11) Region: NINGIZMU 2

- 12.1 2202IR2001A900048880 - UMLAZI - UMLAZI TAXI RANK FROM APPROVED TAXI RANK UMLAZI STATION NORTH SIDE ALONG SOKESIMBONE ROAD, TURN LEFT INTO KING DINGANE LEFT INTO SIBUSISO MDAKANE ROAD BECOMING ROAD R1902, PICK AND 'DROP, TURN LEFT INTO PRINCE MCWAYIZENI AND TURN LEFT INTO ISIPINGO OLD MAIN ROAD LEFT TO APPROVED TAXI RANK AT ALEXANDRA ROAD, LEFT INTO CHURCH LANE, TURN RIGHT INTO NWABI ROAD BACK TO ISIPINGO OLD MAIN ROAD AND PROCEED TO UMLAZI TAXI RANK ALONG THE SAME ROUTE IN REVERSE
- 12.2

2202IR2202IR00048885 - CHARTER SERVICE FROM UMLAZI NORTH TAXI RANK TO POINTS WITHIN THE PROVINCE OF KWAZULU NATAL AND RETURN. (NB ONLY FOR INDEFINITE PERMITS / OL)

- 12.3 2202IR2202IR00048886 - CONDITIONS 1. ALL PASSENGERS WILL BE PICKED UP AND DROPPED OFF IN AREAS DESIGNATED BY THE MUNICIPALITY FOR 2202IR2202IR20048886 - CONDITIONS 1. ALL PASSENGERS WILL BE PICKED UP AND DROPPED OFF IN AREAS DESIGNATED BY THE MUNICIPALITY FOR SUCH PURPOSES2. NO PICK UP OF PASSENGERS WILL BE EFFECTED IN AREAS WHICH DO NOT FALL UNDER THE JURISDICTION OF THE ASSOCIATION SAVE PASSENGERS WHO ARE BEING CONVEYED DIRECTLY TO THE STARTING POINT3. ENTRY OR RANKING ON PRIVATE PROPERTY IS NOT PERMITTED WITHOUT THE WRITTEN PERMISSION OF THE LANDLORD, A COPY OF WHICH MUST BE SUPPLIED TO THE BOARD.4. WITHOUT HAVING ENTERED INTO AN AGREEMENT WITH OTHER OPERATORS ON A COMMON ROUTE AS CONTEMPLATED SECTION 88(2)(B) OF AGT 22 OF 2000, THE PICKING UP OR SETTING DOWN OF PASSENGERS ON SUCH ROUTE IS NOT PERMITTED. A COPY OF SUCH AGREEMENT MUST BE SUPPLIED TO THE BOARD.5. AT RANKS, WHETHER ON STREET OR OFF STREET, ONLY THE TAXIS THAT CAN BE ACCOMMODATED IN THE DEMARCATED AREA MAY OCCUPY THE RANK. EXCESS VEHICLES MUST HOLD ELSEWHERE.6. NO PICKING UP OR SETTING DOWN OF PASSENGERS PERMITTED ON ROUTE 5 ALONG THE WESTERN FREEWAY (N3) AND THE M13 EITHER WAY.
- 12.4 2202IR239IVY00048878 - UMLAZI TO QUEEN STREET

FROM APPROVED TAXI RANK UMLAZI STATION NORTH SIDE INTO SOKESIMBONE ROAD LEFT INTO KING DINGANE BORABORA TURN AROUND TO KING DINGANE, LEFT INTO SIBUSISO MDAKANE ROAD R1902 PICK N' DROP LEFT INTO MANGOSUTHU HIGH WAY PICK 'N DROP LEFT INTO PRINCE MSHIYENI MEMORIAL HOSPITAL, BACK TO MANGOSUTHU HIGHWAY, LEFT INTO R02, RIGHT INTO MA, LEFT INTO MOORE ROAD RIGHT INTO WARWICK AVENUE, TURN RIGHT TO WEST STREET DROP PASSENGERS ALONG WEST STREET RIGHT INTO POINT ROAD RIGHT INTO FISHER STREET, RIGHT INTO SHEPSTONE STREET, LEFT INTO PINE STREET, RIGHT INTO FISHER STREET, RIGHT INTO SHEPSTONE STREET, LEFT INTO PINE STREET, RIGHT INTO FISHER STREET RIGHT INTO QUEEN STREET TAXI RANK AND PROCEED TO QUEEN STREET RANK

FROM QUEEN STREET, RIGHT INTO RUSSELL STREET, LEFT INTO LEOPOLD STREET, LEFT INTO MARKET ROAD, INTO THE SERVICE ROAD BEHIND THI ENGLISH MARKET, AND PROCEED TO THE TAXI RANK.

FROM QUEEN STREET TAXI RANK, RIGHT INTO RUSSELL STREET, LEFT INTO LEOPOLD STREET, LEFT INTO MARKET ROAD, INTO WILLIAMS ROAD, LEFT INTO MOORE ROAD, INTO INKOSI ALBERT LUTHULI FREEWAY (M4), AND PROCEED TO UMLAZI ALONG THE FORWARD ROUTE IN REVERSE.

FROM WARWICK AVENUE TAXI RANK, LEFT INTO WEST STREET, RIGHT INTO WILLIAMS ROAD, LEFT INTO MOORE ROAD, INTO INKOSI ALBERT LUTHUL FREEWAY (M4), AND PROCEED TO UMLAZI ALONG THE FORWARD ROUTE IN REVERSE NB:NO PICKING UP OF PASSENGERS IN THE CBD ON THE INWARD JOURNEY AND NO DROPPING OFF ON THE OUTWARD JOURNEY.

12.5 2202IR239QA300048879 - UMLAZI- DALTON ROAD (INANDA

ZEOZINZOSCADO O OMINIZIO DIMINIZIO DI MILIONI CONTROLO DI MONOSCATA DELL'ANTO DELL'ANT IN DALTON ROAD.

RETOWN. FROM DALTON ROAD, TURN RIGHT INTO WILLIAMS ROAD, INTO SYDNEY ROAD, INTO SARNIA, UMBILO ROAD, INTO EDWIN SWALES VC DRIVE (Mº), RIGHT INTO SOUTH COAST ROAD, INTO MANGOSUTHU HIGHWAY (Mº0), RIGHT INTO ROAD 1902 INTO SIBUSISO MDAKANE AND PROCEED AS PER FORWARD ROUTE IN REVERSE TO UMLAZI TAXI RANK AT UMLAZI STATION NORTH SIDE.

12.6

2202IR239BKG00048881 - UMLAZI - R102 DURBAN INT. M30 UMLAZI OFF RAMP (MEREWENT) FROM APPROVED TAXI RANK UMLAZI STATION NORTH SIDE SOKESIMBONE ROAD TURN LEFT KING DINGANE, BORABORA ROAD TURN AROUND BACK INTO KING DINGANE LEFT INTO SIBUSISO MDAKANE ROAD BECOMING ROAD R1902 PICK 'N DROP, TURN LEFT INTO PRINCE MCWAHYENZI AND TURN LEFT INTO ISIPINGO OLD MAIN ROAD, TURN RIGHT INTO RANA ROAD, TURN RIGHT INTO R102 TURN LEFT INTO PROSPECTION INDUSTRIAL AREA, PICK - UP AND SET DOWN AND RETURN TO UMLAZI NORTH TAXI RANK ALONG THE SAME ROUTE IN REVERSE.

12.7

2202IR2395FB00048882 - UMLAZI - SWANFIELD ROAD (ASHLEY)
FROM APPROVED TAXI RANK UMLAZI STATION NORTH SIDE SOKESIMBONE TURN LEFT KING DINGANE BORABORA TURN AROUND BACK TO KING
DINGANE LEFT SIBUSISO MDAKANE ROAD BECOMING ROAD R1902 PICK 'N DROP TURN LEFT MANGOSUTHU HIGHWAY PICK 'N DROP PRINCE
MSHIYENI MEMORIAL HOSPITAL TURN LEFT TO R102 UMBILO ROAD, BEREA ROAD AND PROCEED INTO AND ALONG THE WESTERN FREEWAY (NS)
TURN LEFT INTO M13 AND TURN LEFT INTO RICHMOND ROAD, TURN RIGHT INTO ALEXANDRA ROAD, CLARK ROAD RIGHT INTO MOSS ROAD RIGHT
INTO ALEXANDRA ROAD TO APPROVED TAXI STOP IN SWANFIELD ROAD, WESTMED, AND RETURN ALONG THE SAME ROUTE TO UMLAZI NORTH TAXI
RANK IN BEVERSE RANK IN REVERSE



LGKZNG17-2019-JUL

REGION: ALL

Application Number: APP0113846 1)

Applicant: NC MAKHUBO 3) ID NO. 8009205348082

Association: UMLAZI NORTH TAXI OWNERS ASSOCIATION

Existing Licence Holder: ZC MAKHUBO 5)

ID NO. 5605305764087

Gazette Number: LGKZNG17-2019-JUL 2)

4) Applicant Address: UMLAZI TOWNSHIP

4066

Existing Licence Holder Address: 6)

BB1371 UMLAZI T/SHIP UMLAZI, DURBAN KWAZULU NATAL

4031

Type of application: RENEWAL AND NORMAL TRANSFER

Vehicle Type: MINIBUS 9)

- Operating Licence Number: LGKZN1203000249 8)
- 1 X 15 (SEATED) + 0 (STANDING) 10)

11) Region: NINGIZMU 2

12.1 2202IR2001A900048880 - UMLAZI - UMLAZI TAXI RANK FROM APPROVED TAXI RANK UMLAZI STATION NORTH SIDE ALONG SOKESIMBONE ROAD, TURN LEFT INTO KING DINGANE LEFT INTO SIBUSISO MDAKANE ROAD BECOMING ROAD R1902, PICK AND 'DROP, TURN LEFT INTO PRINCE MCWAYIZENI AND TURN LEFT INTO ISIPINGO OLD MAIN ROAD LEFT TO APPROVED TAXI RANK AT ALEXANDRA ROAD, LEFT INTO CHURCH LANE, TURN RIGHT INTO NWABI ROAD BACK TO ISIPINGO OLD MAIN ROAD AND PROCEED TO UMLAZI TAXI RANK ALONG THE SAME ROUTE IN REVERSE

12.2 2202IR2202IR00048885 - CHARTER SERVICE

FROM UMLAZI NORTH TAXI RANK TO POINTS WITHIN THE PROVINCE OF KWAZULU NATAL AND RETURN. (NB ONLY FOR INDEFINITE PERMITS / OL)

12.3 2202IR2202IR00048886 - CONDITIONS 1. ALL PASSENGERS WILL BE PICKED UP AND DROPPED OFF IN AREAS DESIGNATED BY THE MUNICIPALITY FOR 2202IR2202IR30048886 - CONDITIONS 1. ALL PASSENGERS WILL BE PICKED UP AND DROPPED OFF IN AREAS DESIGNATED BY THE MUNICIPALITY FOR SUCH PURPOSES2. NO PICK UP OF PASSENGERS WILL BE EFFECTED IN AREAS WHICH DO NOT FALL UNDER THE JURISDICTION OF THE ASSOCIATION SAVE PASSENGERS WHO ARE BEING CONVEYED DIRECTLY TO THE STARTING POINT3. ENTRY OR RANKING ON PRIVATE PROPERTY IS NOT PERMITTED WITHOUT THE WRITTEN PERMISSION OF THE LANDLORD, A COPY OF WHICH MUST BE SUPPLIED TO THE BOARD.4. WITHOUT HAVING ENTERED INTO AN AGREEMENT WITH OTHER OPERATORS ON A COMMON ROUTE AS CONTEMPLATED SECTION 88(2)(B) OF ACT 22 OF 2000, THE PICKING UP OR SETTING DOWN OF PASSENGERS ON SUCH ROUTE IS NOT PERMITTED. A COPY OF SUCH AGREEMENT MUST BE SUPPLIED TO THE BOARD.5. AT RANKS, WHETHER ON STREET OR OFF STREET, ONLY THE TAXIS THAT CAN BE ACCOMMODATED IN THE DEMARCATED AREA MAY OCCUPY THE RANK. EXCESS VEHICLES MUST HOLD ELSEWHERE.6. NO PICKING UP OR SETTING DOWN OF PASSENGERS PERMITTED ON ROUTE 5 ALONG THE WESTERN FREEWAY (N3) AND THE M13 EITHER WAY.

12.4 2202IR239IVY00048878 - UMLAZI TO QUEEN STREET

> FROM APPROVED TAXI RANK UMLAZI STATION NORTH SIDE INTO SOKESIMBONE ROAD LEFT INTO KING DINGANE BORABORA TURN AROUND TO KING DINGANE, LEFT INTO SIBUSISO MDAKANE ROAD R1902 PICK N' DROP LEFT INTO MANGOSUTHU HIGH WAY PICK 'N DROP LEFT INTO PRINCE MSHIYENI MEMORIAL HOSPITAL, BACK TO MANGOSUTHU HIGHWAY, LEFT INTO R02, RIGHT INTO MA, LEFT INTO MOORE ROAD RIGHT INTO WARWICK AVENUE, TURN RIGHT TO WEST STREET DROP PASSENGERS ALONG WEST STREET RIGHT INTO POINT ROAD RIGHT INTO FISHER STREET, RIGHT INTO SHEPSTONE STREET, LEFT INTO PINE STREET, RIGHT INTO SHEPSTONE STREET, LEFT INTO PINE STREET, RIGHT INTO FISHER STREET RIGHT INTO QUEEN STREET TAXI RANK AND PROCEED TO QUEEN STREET RANK.

FROM QUEEN STREET, RIGHT INTO RUSSELL STREET, LEFT INTO LEOPOLD STREET, LEFT INTO MARKET ROAD, INTO THE SERVICE ROAD BEHIND THI ENGLISH MARKET, AND PROCEED TO THE TAXI RANK.

FROM QUEEN STREET TAXI RANK, RIGHT INTO RUSSELL STREET, LEFT INTO LEOPOLD STREET, LEFT INTO MARKET ROAD, INTO WILLIAMS ROAD, LEFT INTO MOORE ROAD, INTO INKOSI ALBERT LUTHULI FREEWAY (M4), AND PROCEED TO UMLAZI ALONG THE FORWARD ROUTE IN REVERSE.

FROM WARWICK AVENUE TAXI RANK, LEFT INTO WEST STREET, RIGHT INTO WILLIAMS ROAD, LEFT INTO MOORE ROAD, INTO INKOSI ALBERT LUTHUL FREEWAY (M4), AND PROCEED TO UMLAZI ALONG THE FORWARD ROUTE IN REVERSE NB:NO PICKING UP OF PASSENGERS IN THE CBD ON THE INWARD JOURNEY AND NO DROPPING OFF ON THE OUTWARD JOURNEY.

12.5 2202IR239QA300048879 - UMLAZI- DALTON ROAD (INANDA

FROM APPROVED TAXI RANK UMLAZI STATION NORTH SIDE SOKESIMBONE ROAD, LEFT INTO KING DINGANE, BORABORA TURN TO KING DINGANE INTO SIBUSISO MDAKANE ROAD BECOMING ROAD R1902, PICK 'N DROP, JOINING SOUTH COAST ROAD, EDWIN SWALES VC DRIVE, M7 RIGHT INTO SARNIA ROAD PASS ROSSBURGH, RIGHT TURN UMBILO ROAD RIGHT TURN GALE STREET TURN RIGHT INTO DALTON ROAD TO APPROVED TAXI STOF IN DALTON ROAD.

RETURN. FROM DALTON ROAD, TURN RIGHT INTO WILLIAMS ROAD, INTO SYDNEY ROAD, INTO SARNIA, UMBILO ROAD, INTO EDWIN SWALES VC DRIVE (M/), RIGHT INTO SOUTH COAST ROAD, INTO MANGOSUTHU HIGHWAY (M/0), RIGHT INTO ROAD 1902 INTO SIBUSISO MDAKANE AND PROCEED AS PER FORWARD ROUTE IN REVERSE TO UMLAZI TAXI RANK AT UMLAZI STATION NORTH SIDE.

12.6

2202IR239BKG00048881 - UMLAZI - R102 DURBAN INT. M30 UMLAZI OFF RAMP (MEREWENT) FROM APPROVED TAXI RANK UMLAZI STATION NORTH SIDE SOKESIMBONE ROAD TURN LEFT KING DINGANE, BORABORA ROAD TURN AROUND BACK INTO KING DINGANE LEFT INTO SIBUSISO MDAKANE ROAD BECOMING ROAD R1902 PICK 'N DROP, TURN LEFT INTO PRINCE MCWAHYENZI AND TURN LEFT INTO ISIPINGO OLD MAIN ROAD, TURN RIGHT INTO RANA ROAD, TURN RIGHT INTO R102 TURN LEFT INTO PROSPECTION INDUSTRIAL AREA, PICK - UP AND SET DOWN AND RETURN TO UMLAZI NORTH TAXI RANK ALONG THE SAME ROUTE IN REVERSE.

12.7

2202IR2395FB00048882 - UMLAZI - SWANFIELD ROAD (ASHLEY)
FROM APPROVED TAXI RANK UMLAZI STATION NORTH SIDE SOKESIMBONE TURN LEFT KING DINGANE BORABORA TURN AROUND BACK TO KING
DINGANE LEFT SIBUSISO MDAKANE ROAD BECOMING ROAD R1902 PICK 'N DROP TURN LEFT MANGOSUTHU HIGHWAY PICK 'N DROP PRINCE
MSHIYENI MEMORIAL HOSPITAL TURN LEFT TO R102 UMBILO ROAD, BEREA ROAD AND PROCEED INTO AND ALONG THE WESTERN FREEWAY (N3) INSTITUTE IN MINISTRAL DISTRICT TO RICE WINDER AND THE MET TO AND AND THE AND ALONG THE WESTERN FREEWAT (IN)

TURN LEFT INTO M13 AND TURN LEFT INTO RICHMOND ROAD, TURN RIGHT INTO ALEXANDRA ROAD, CLARK ROAD RIGHT INTO MOSS ROAD RIGHT

INTO ALEXANDRA ROAD TO APPROVED TAXI STOP IN SWANFIELD ROAD, WESTMED, AND RETURN ALONG THE SAME ROUTE TO UMLAZI NORTH TAXI RANK IN REVERSE

2)

4)

6)

8)

10)



GAZETTE

LGKZNG17-2019-JUL

REGION: ALL

Gazette Number: LGKZNG17-2019-JUL

Existing Licence Holder Address:

1 X 9-16 (SEATED) + 0 (STANDING)

Operating Licence Number: LGKZN1203000090

Applicant Address:

NOT APPLICABLE

BLUFF 4052

197 WATSONIA ROAD

1) Application Number: APP0113851

3) Applicant: M MSHENGU ID NO. 7910295461084

Association: KWAMNYANDU TAXI OWNERS ASSOCIATION

5) Existing Licence Holder: NOT APPLICABLE

ID NO. NOT APPLICABLE

- T.... - f - ... II--+i--- NEW OREDATING LIGENOE

9) Vehicle Type: MINIBUS TAXI

11) Region: NINGIZMU 2

7) Type of application: NEW OPERATING LICENCE

12.1 2206QB21004R00049767 - UMLAZI SECTION Z TO DURBAN METRO

FROM Z RANK JOIN ROAD 2403 TO PHASE 4.5.6.7.8, LEFT INTO ROAD 2456 INTO ROAD 2474 AND RETURN ALONG ROAD 2456, RIGHT INTO ROAD 2403, RIGHT INTO SOUTH SPINAL ROAD, TURN INTO (MR60), UMBUMBULU ROAD TO Y SECTION PHILANI AREA AND RETURN, TURN LEFT INTO MR60, RIGHT INTO ROAD 2103 U SECTION, TURN LEFT INTO ROAD 2108, RIGHT INTO MAYIBUYE DRIVE, TURN LEFT INTO GUM TREE CRESCENT, JOIN MAYIBUYE DRIVE AND PROCEED AS PER ROUTES.

12.2 2206QB21004R00049768 - UMLAZI SECTION Z TO DURBAN METRO

FROM Z RANK JOIN MKHIWANE STREET, LEFT INTO MAYIBUYE DRIVE, TURN RIGHT INTO ROAD1603, TURN RIGHT INTO UMDLEBE ROAD, RIGHT INTO BANANA ROAD, LEFT JOIN UMDLEBE ROAD, RIGHT INTO ROAD 1603 INTO ROAD 1703, 1702, UNIT 17, TURN RIGHT, JOIN MANGOSUTHU HIGHWAY AND PROCEED AS PER ROUTE 5.

- 12.3 2206QB21004R00049765 UMLAZI SECTION Z TO DURBAN METRO
 FROM Z RANK, JOIN SPINAL ROAD, TURN RIGHT INTO SIMELNANE ROAD, TURN RIGHT INTO DINIZULU GROVE, TURN RIGHT INTO BHUBESI PLACE AA,
 TURN RIGHT INTO NGWENYA GROVE, TURN RIGHT INTO BOYI SIMELANE AVENUE, LEFT INTO MUGABE ROAD, LEFT INTO SOUTH SPINAL ROAD AND
 PROCEED AS PER ROUTE 5.
- 12.4 | 2206QB21004R00049766 UMLAZI SECTION Z TO DURBAN METRO

FROM Z RANK, JOIN SOUTH SPINAL ROAD, TURN RIGHT INTO CHICAGO CRESCENT AA AND RETURN RIGHT INTO SOUTH SPINAL ROAD TO CC SECTION, SOUTH SPINAL ROAD, TURN INTO BHAMBATHA STREET, TURN INTO SHAKA CIRCLE (BB). TURN RIGHT INTO BHAMBATHA STREET, TURN LEFT INTO JEQE LN, TURN RIGHT INTO MAFUKUZELA STREET, TURN LEFT INTO MSQHOBOZA CRESCENT, TURN LEFT INTO MYANDU ROAD, TURN RIGHT INTO NANDI ROAD, LEFT INTO MAFUKUZELA STREET, RIGHT INTO JEQE LN, LEFT INTO SOUTH SPINAL ROAD AND PROCEED AND PROCEED AS JEER ROUTE 5.

- 12.5 2206QB21004R00049769 UMLAZI SECTION Z TO DURBAN METRO
 - 5.1. FROM Z RANK, JOIN SOUTH SPINAL ROAD, LEFT INTO ROAD 2631 INTO KING SENZANGAKHONA CLOSE AND RETURN RIGHT INTO SOUTH SPINAL ROAD, TURN RIGHT INTO ROAD 2403, INTO MAYIBUYE STREET, TURN LEFT INTO PHAMBILI ROAD, P SECTION, TURN RIGHT INTO MAYIBUYE DRIVE, TURN LEFT INTO ROAD 421 AND JOIN MANGOSUTHU HIGHWAY, V ROBOT, PASS EZIMBUZINI, PASS MSHIYENI HOSPITAL, PASS REUNION, JOIN 1810, JOIN MAY FREEWAY TO DURBAN INTO WEST STREET TO POINT ROAD, TURN LEFT INTO FIELD STREET, TURN LEFT INTO PINE STREET, ALONG KINGSGATE TO MARKET, TO RANK101/50 AND RETURN ALONG THE SAME ROUTE IN REVERSE.
 - 5.2. FROM Z RANK JOIN MKHIWANE STREET, LEFT INTOMAYIBUYE DRIVE, TURN RIGHT INTO ROAD1603, INTOEPHRAIM MDALA INTO MAPHUMULO ROAD, RIGHT INTOMANGOSUTHU HIGHWAY TO SOUTH COAST ROAD PASS WEMA, MOBENI, CLAIRWOOD, LEFT INTO EDWIN SWALES VCDRIVE RIGHT INTO SARNIA ROAD, INTO UMBILO ROAD, RIGHTINTO BEREA ROAD, LEFT INTO WARWICK AVENUE, RIGHT INTO ALICE STREET, RIGHT INTO MARKET ROAD AND PROCEED TO MARKET RANK 101/50, AND RETURN.
 - 5.3. FROM MANGOSUTHU HIGHWAY, RIGHT INTO ROAD NO.12 AND PROCEED TURNING LEFT INTO EZIMBUZINI TAXI RANK OR PROCEED JOINING OLD SOUTH COAST ROAD, RIGHT INTO SOUTH COAST ROAD, PROCEED TO JOIN M4 INKOSI ALBERTLUTHULI FREEWAY AND PROCEED TO RANK10.1/50.
 - 5.4. FROM MANGOSUTHU HIGHWAY TURN LEFT INTO OFF RAMP "TO MSHIYENI HOSPITAL AND TURNING LEFT INTO AN ONRAMP TO MANGOSUTHU HIGHWAY INTO SOUTH COAST ROAD AND PROCEED TO THE M4 (INKOSI ALBERT LUTHULI FREEWAY). LEFT INTO MOORE ROAD OFF RAMP INTO WARWICK AVENUE, RIGHT INTO ALICE STREET, RIGHT INTO MARKET ROAD AND PROCEED TO RANKI01/50 ON MARKET ROAD.

ALTERNATIVE

- 5.5. FROM M4 RIGHT INTO WEST STREET INTO POINT ROAD, RIGHT "INTO BAY TERRACE, RIGHT INTO STANGER STREET, LEFT INTO ORDNANCE ROAD, INTO LEOPARD STREET, INTO WARWICK AVENUE, RIGHT INTO ALICE STREET, RIGHT INTO MARKET ROAD AND PROCEED TO RANKO1/50 ON MARKET ROAD AND RETURN SUBSTANTIALLY ALONG THE SAME ROUTE IN REVERSE.
- 5.6. FROM M4 LEFT INTO MOORE ROAD OFF RAMP INTO WARWICK "AVENUE, RIGHT INTO ALICE STREET, RIGHT INTO GREYSTREET, RIGHT INTO QUEEN STREET AND PROCEED TO RANK ON QUEEN OUTSIDE THE CATHEDRAL, RANK101 AND RETURN SUBSTANTIALLY ALONG THE SAME ROUTE IN REVERSE



LGKZNG17-2019-JUL

REGION: ALL

Application Number: APP0113855 1)

Applicant: BF GUMEDE ID NO. 5508150581087 3)

Association: FOLWENI TAXI ASSOCIATION

Existing Licence Holder: NOT APPLICABLE **ID NO.** NOT APPLICABLE

Type of application: NEW OPERATING LICENCE 7)

Vehicle Type: MINIBUS TAXI 9)

Region: NINGIZMU 1 11)

5)

Gazette Number: LGKZNG17-2019-JUL 2)

Applicant Address: MPHUSHENI SCHOOL 4) UMBUMBULU KWA-ZULU NATAL 4105

6) **Existing Licence Holder Address:**

NOT APPLICABLE

Operating Licence Number: LGKZN1103000071 8)

1 X 9-16 (SEATED) + 0 (STANDING) 10)

12.1

2206PT2209WC00051018 - FOLWENI TO ISIPINGO FROM ISIPINGO FROM ISIPINGO RANK ON JADWAT STREET, RIGHT OLD MAIN ROAD, TURN RIGHT TO M85, PROCEED TOWARDS MALUKAZI TOWNSHIP. AFTER PASSING MBHOKODWENI BRIDGE, DROPPING AND PICKING OF PASSENGERS GOING TO FOLWENI, PASSING EMATSHENI AMHLOPHE, NSIMBINI, POLICE STATION, NKONKA RESERVE, DODOZA RESERVE, FOLWENI GARAGE, FOLWENI POLICE STATION, TURN LEFT NDABEZITHA ROAD, INTO FOLWENI TAXI RANK AND RETURN BACK ON THE SAME ROUTE.



LGKZNG17-2019-JUL

REGION: ALL

Application Number: APP0113858

Applicant: NC MAKHUBO 3) ID NO. 8009205348082

1)

Association: UMLAZI NORTH TAXI OWNERS ASSOCIATION

Existing Licence Holder: ZC MAKHUBO 5)

ID NO. 5605305764087

Gazette Number: LGKZNG17-2019-JUL 2)

4) Applicant Address: BB1371 UMLAZI TOWNSHIP

4066

Existing Licence Holder Address:

BB1371 UMLAZI T/SHIP UMLAZI, DURBAN KWAZULU NATAL

4031

6)

Type of application: RENEWAL AND NORMAL TRANSFER 7)

Vehicle Type: MINIBUS 9)

Operating Licence Number: LGKZN1203000248 8)

1 X 15 (SEATED) + 0 (STANDING) 10)

11) Region: NINGIZMU 2

12.1 2202IR2001A900048880 - UMLAZI - UMLAZI TAXI RANK FROM APPROVED TAXI RANK UMLAZI STATION NORTH SIDE ALONG SOKESIMBONE ROAD, TURN LEFT INTO KING DINGANE LEFT INTO SIBUSISO MDAKANE ROAD BECOMING ROAD R1902, PICK AND 'DROP, TURN LEFT INTO PRINCE MCWAYIZENI AND TURN LEFT INTO ISIPINGO OLD MAIN ROAD LEFT TO APPROVED TAXI RANK AT ALEXANDRA ROAD, LEFT INTO CHURCH LANE, TURN RIGHT INTO NWABI ROAD BACK TO ISIPINGO OLD MAIN ROAD AND PROCEED TO UMLAZI TAXI RANK ALONG THE SAME ROUTE IN REVERSE

12.2

2202IR2202IR00048885 - CHARTER SERVICE FROM UMLAZI NORTH TAXI RANK TO POINTS WITHIN THE PROVINCE OF KWAZULU NATAL AND RETURN. (NB ONLY FOR INDEFINITE PERMITS / OL)

12.3 2202IR2202IR00048886 - CONDITIONS 1. ALL PASSENGERS WILL BE PICKED UP AND DROPPED OFF IN AREAS DESIGNATED BY THE MUNICIPALITY FOR 2202IR2202IR20048886 - CONDITIONS 1. ALL PASSENGERS WILL BE PICKED UP AND DROPPED OFF IN AREAS DESIGNATED BY THE MUNICIPALITY FOR SUCH PURPOSES2. NO PICK UP OF PASSENGERS WILL BE EFFECTED IN AREAS WHICH DO NOT FALL UNDER THE JURISDICTION OF THE ASSOCIATION SAVE PASSENGERS WHO ARE BEING CONVEYED DIRECTLY TO THE STARTING POINT3. ENTRY OR RANKING ON PRIVATE PROPERTY IS NOT PERMITTED WITHOUT THE WRITTEN PERMISSION OF THE LANDLORD, A COPY OF WHICH MUST BE SUPPLIED TO THE BOARD.4. WITHOUT HAVING ENTERED INTO AN AGREEMENT WITH OTHER OPERATORS ON A COMMON ROUTE AS CONTEMPLATED SECTION 88(2)(B) OF AGT 22 OF 2000, THE PICKING UP OR SETTING DOWN OF PASSENGERS ON SUCH ROUTE IS NOT PERMITTED. A COPY OF SUCH AGREEMENT MUST BE SUPPLIED TO THE BOARD.5. AT RANKS, WHETHER ON STREET OR OFF STREET, ONLY THE TAXIS THAT CAN BE ACCOMMODATED IN THE DEMARCATED AREA MAY OCCUPY THE RANK. EXCESS VEHICLES MUST HOLD ELSEWHERE.6. NO PICKING UP OR SETTING DOWN OF PASSENGERS PERMITTED ON ROUTE 5 ALONG THE WESTERN FREEWAY (N3) AND THE M13 EITHER WAY.

12.4 2202IR239IVY00048878 - UMLAZI TO QUEEN STREET

> FROM APPROVED TAXI RANK UMLAZI STATION NORTH SIDE INTO SOKESIMBONE ROAD LEFT INTO KING DINGANE BORABORA TURN AROUND TO KING DINGANE, LEFT INTO SIBUSISO MDAKANE ROAD R1902 PICK N' DROP LEFT INTO MANGOSUTHU HIGH WAY PICK 'N DROP LEFT INTO PRINCE MSHIYENI MEMORIAL HOSPITAL, BACK TO MANGOSUTHU HIGHWAY, LEFT INTO R02, RIGHT INTO MA, LEFT INTO MOORE ROAD RIGHT INTO WARWICK AVENUE, TURN RIGHT TO WEST STREET DROP PASSENGERS ALONG WEST STREET RIGHT INTO POINT ROAD RIGHT INTO FISHER STREET, RIGHT INTO SHEPSTONE STREET, LEFT INTO PINE STREET, RIGHT INTO FISHER STREET, RIGHT INTO SHEPSTONE STREET, LEFT INTO PINE STREET, RIGHT INTO FISHER STREET RIGHT INTO QUEEN STREET TAXI RANK AND PROCEED TO QUEEN STREET RANK

FROM QUEEN STREET, RIGHT INTO RUSSELL STREET, LEFT INTO LEOPOLD STREET, LEFT INTO MARKET ROAD, INTO THE SERVICE ROAD BEHIND THI ENGLISH MARKET, AND PROCEED TO THE TAXI RANK.

FROM QUEEN STREET TAXI RANK, RIGHT INTO RUSSELL STREET, LEFT INTO LEOPOLD STREET, LEFT INTO MARKET ROAD, INTO WILLIAMS ROAD, LEFT INTO MOORE ROAD, INTO INKOSI ALBERT LUTHULI FREEWAY (M4), AND PROCEED TO UMLAZI ALONG THE FORWARD ROUTE IN REVERSE.

FROM WARWICK AVENUE TAXI RANK, LEFT INTO WEST STREET, RIGHT INTO WILLIAMS ROAD, LEFT INTO MOORE ROAD, INTO INKOSI ALBERT LUTHUL FREEWAY (M4), AND PROCEED TO UMLAZI ALONG THE FORWARD ROUTE IN REVERSE NB:NO PICKING UP OF PASSENGERS IN THE CBD ON THE INWARD JOURNEY AND NO DROPPING OFF ON THE OUTWARD JOURNEY.

12.5 2202IR239QA300048879 - UMLAZI- DALTON ROAD (INANDA

ZEOZINZOSCADO O OMINIZIO DIMINIZIO DI MILIONI CONTROLO DI MONOSCATA DELL'ANTO DELL'ANT IN DALTON ROAD.

RETOWN. FROM DALTON ROAD, TURN RIGHT INTO WILLIAMS ROAD, INTO SYDNEY ROAD, INTO SARNIA, UMBILO ROAD, INTO EDWIN SWALES VC DRIVE (Mº), RIGHT INTO SOUTH COAST ROAD, INTO MANGOSUTHU HIGHWAY (Mº0), RIGHT INTO ROAD 1902 INTO SIBUSISO MDAKANE AND PROCEED AS PER FORWARD ROUTE IN REVERSE TO UMLAZI TAXI RANK AT UMLAZI STATION NORTH SIDE.

12.6

2202IR239BKG00048881 - UMLAZI - R102 DURBAN INT. M30 UMLAZI OFF RAMP (MEREWENT) FROM APPROVED TAXI RANK UMLAZI STATION NORTH SIDE SOKESIMBONE ROAD TURN LEFT KING DINGANE, BORABORA ROAD TURN AROUND BACK INTO KING DINGANE LEFT INTO SIBUSISO MDAKANE ROAD BECOMING ROAD R1902 PICK 'N DROP, TURN LEFT INTO PRINCE MCWAHYENZI AND TURN LEFT INTO ISIPINGO OLD MAIN ROAD, TURN RIGHT INTO RANA ROAD, TURN RIGHT INTO R102 TURN LEFT INTO PROSPECTION INDUSTRIAL AREA, PICK - UP AND SET DOWN AND RETURN TO UMLAZI NORTH TAXI RANK ALONG THE SAME ROUTE IN REVERSE.

12.7

2202IR2395FB00048882 - UMLAZI - SWANFIELD ROAD (ASHLEY)
FROM APPROVED TAXI RANK UMLAZI STATION NORTH SIDE SOKESIMBONE TURN LEFT KING DINGANE BORABORA TURN AROUND BACK TO KING
DINGANE LEFT SIBUSISO MDAKANE ROAD BECOMING ROAD R1902 PICK 'N DROP TURN LEFT MANGOSUTHU HIGHWAY PICK 'N DROP PRINCE
MSHIYENI MEMORIAL HOSPITAL TURN LEFT TO R102 UMBILO ROAD, BEREA ROAD AND PROCEED INTO AND ALONG THE WESTERN FREEWAY (NS)
TURN LEFT INTO M13 AND TURN LEFT INTO RICHMOND ROAD, TURN RIGHT INTO ALEXANDRA ROAD, CLARK ROAD RIGHT INTO MOSS ROAD RIGHT
INTO ALEXANDRA ROAD TO APPROVED TAXI STOP IN SWANFIELD ROAD, WESTMED, AND RETURN ALONG THE SAME ROUTE TO UMLAZI NORTH TAXI
RANK IN BEVERSE RANK IN REVERSE



LGKZNG17-2019-JUL

REGION: ALL

Application Number: APP0113874 1)

Applicant: MS MHLAMBI 3) ID NO. 5507315494087

Association: OSIZWENI TAXI ASSOCIATION

Gazette Number: LGKZNG17-2019-JUL 2)

4) Applicant Address: OSIZWENI KWAZULU- NATAL

6) **Existing Licence Holder Address:**

NOT APPLICABLE

Type of application: NEW OPERATING LICENCE

Existing Licence Holder: NOT APPLICABLE **ID NO.** NOT APPLICABLE

Vehicle Type: MINIBUS 9)

5)

11) Region: AMAJUBA

Operating Licence Number: LGKZN0103000456 8)

1 X 12 (SEATED) + 0 (STANDING) 10)

2100F52100F500047716 - OSIZWENI TO NEWCASTLE

(A) OSIZWENI TAXI ASSOCIATION ROUTES TO NEWCASTLE STARTING POINTS 1. FROM SECTION C OSIZWENI (BOB'S SHOPPING COMPLEX).

1. FROM SECTION C OSIZWENI (BOB'S SHOPPING COMPLEX).

(A) TURN LEFT TO KHUZANI SHOPPING COMPLEX ON THE INTERSECTIONTURN LEFT TO MSOMI, PROCEED AND TURN RIGHT TO MAKHANYA ROAD, PROCEED TILL INTERSECTION AND TURN RIGHT FIVE STAR SHOPPINGCENTRE, TURN LEFT TO XOLANI HIGH SCHOOL ROAD, PROCEED TILLINTERSECTION AND TURN RIGHT TO EMPOMPINI CENTRE THEN TURNLEFT TO (R34) NEWCASTLE ROAD.

(B) TURN RIGHT TO LONG HOMES AREA, PROCEED AND TURN LEFT TO TOPRANK, PROCEED UNTIL VALLEY CAFE INTERSECTION AND TURN RIGHTTO POLICE STATION ROAD AND ON THE INTERSECTION TURN LEFT TOWARD SIX, ZAMAZAMA, PROCEED TILL MAKHASANA INTERSECTION ANDTURN RIGHT, PROCEED AND TURN LEFT TO EMPOMPINI, TURN LEFT TO(R34)NEWCASTLE ROAD.

(C) PROCEED TO OSIZWENI HIGH SCHOOL TURN LEFT AND TURN RIGHT TOTOP RANK, PROCEED TILL VALLEY CAFE INTERSECTION, PROCEEDTILL EGAGASINI GENERAL DEALER, PHUMLA MQASHI GENERAL DEALER, MAKHASANA GENERAL DEALER PROCEED AND TURN LEFT TO EMPOMPINIAREA AND TURN LEFT TO (R34)NEWCASTLE ROAD.

AND TURN LEFT TO (R34)NEWCASTLE ROAD.

(A) PROCEED FROM MATHUKUSA INTERSECTION WITH (R34) NEWCASTLEROAD TILL N11 (NATIONAL ROAD)TURN TO LEFT TO N11 THEN TURNRIGHT TO LADYSMITH ROAD, ALLEN STREET AND TURN LEFT TOKIRKLAND STREET TURN RIGHT TO VOORTREKKER AND TO TONEWCASTLE TERMINUS AND

NE IONN. (B) PROCEED FROM MATHUKUSA INTERSECTION WITH (R34) NEWCASTLEROAD TILL INTERSECTION TURN RIGHT TO N11 (NATIONAL ROAD) ANDPROCEED TILL THE LEFT OFF-RAMP TO ALBERT WESSEL DRIVE ANDPROCEED TO THE THIRD INTERSECTION AND TURN RIGHT TOLADYSMITH ROAD, ALLEN STREET AND TURN LEFT TO EITHERMURCHISON OR KIRKLAND STREET TURN RIGHT TO VOORTREKKER ROADTO NEWCASTLE TERMINUS AND RETURN ALONG THE RESERVE ROUTE TOOSIZWENI. CONDITIONS: NO PICKING UP OR DROPPING OFF ON THE N34 AND N11.

12.2 2202BQ2202BQ00050320 - NEWCASTLE TO BENONI

2202BQ2202BQ00050320 - NEWCASTLE TO BENONI FROM TERMINUS TURN LEFT TO VORTREKKER STREET AND TURN LEFT TO KIRKLAND STREET AND TURN LEFT TO ALLEN STREET. PROCEED TILL OFF-RAMP AND TURN LEFT TO VIOL (NATIONAL ROAD) TO VOLKSRUST (NO PICKING UP OR DROPPING OFF IN VOLKRUST). FROM M1 PROCEED TILL LANGSNEK STREET, VOLKSRUST. PROCEED TILL JOUBERT STREET AND TURN LEFT TO DAN PIENAAR STREET AND TURN RIGHT TO £3 TO STANDERTON (NO PICKING UP OR DROPPING OFF IN STANDERTON). PROCEED TILL BOTHA STREET, STANDERTON. PROCEED TILL HANDEL STREET AND PROCEED TILL LOMBARD STREET AND TURN LEFT TO R23 TO HEIDELBERG (NO PICKING UP OR DROPPING OFF IN HEIDELBERG), R42 PAST NIGEL, R51 TO SPRINGS, PROCEED AND TURN LEFT TO M7 AND TURN LEFT TO R29 TO SPRINGS AND TURN LEFT TO EMBLO ROAD. PROCEED TILL SECOND AVENUE TURN RIGHT TO SPRINGS TAXI RANK (DROP OFF ON FORWARD JOURNEY ONLY). FROM THERE TURN RIGHT TO FIRST STREET AND TURN RIGHT TO SECOND STREET AND TURN LEFT TO FOURTH AVENUE AND PROCEED TILL £9. PROCEED TILL £1 TO BENONI AND TURN RIGHT TO PAUL KRUGER AND TURN LEFT TO MAIN REEF ROAD AND TURN LEFT TO WILSTEARD AVENUE AND TURN LEFT TO HARPUR EVE STREET AND TURN RIGHT TO BENONI STATION TAXI RANK. FROM BENONI STATION TAXI RANK TROM BENONI STATION TO LUTON ROAD AND TURN RIGHT TO LIVERPOOL ROAD AND TURN LEFT TO VAN DYK ROAD. TURN RIGHT TO BARRY MARAIS ROAD AND TURN RIGHT TO R23 TO HEIDELBERG, RETURN VIA SAME ROADS AS FORWARD JOURNEY VIA HEIDELBERG, STANDERTON, VOLKSRUST.



LGKZNG17-2019-JUL

REGION: ALL

Application Number: APP0113876	2)	Gazette Number: LGKZNG17-2019-JUL			
Applicant: J MTUNGWA ID NO. 6404010384087 Association: SINATHING TAXI ASSOCIATION	4)	Applicant Address: 570668 SNATHING LOCATION PMBURG KWAZULU NATAL 3201			
Existing Licence Holder: NOT APPLICABLE ID NO. NOT APPLICABLE	6)	Existing Licence Holder Address: NOT APPLICABLE			
Type of application: NEW OPERATING LICENCE	8)	Operating Licence Number: LGKZN0403000225			
Vehicle Type: MINIBUS	10)	1 X 15 (SEATED) + 0 (STANDING)			
11) Region: UMGUNGUNDLOVU					
12.1 22068T22068T00053673 - SINATHING TO RETIEF STREET TERMINAL					
INBOUND FROM: SINATHING TERMINUS? MPUNGOSE (KPE0018) VIA MPUNGOSE, SINATHING, DAMBUZA, SITEBHSINI, MR7, EDENDALE, LONGMARKET TO RETIEF STREET TERMINAL (KPC0022)					
OUTBOUND FROM: RETIEF STREET TERMINAL (KPC0022) VIA RETIEF, PIETERMARITZ, WEST STREET BUS/ TAXI STATION, WEST, LOOP, EDENDALE, MR7, SITEBHSINI, DAMBUZA, SINATHING, MPUNGOSE TO SINATHING TERMINUS- MPUNGOSE (KPE0018).					
2.2 22068T22068T00053675 - SINATHING TO SLATTER STREET TAXI TERMINAL					
INBOUND FROM:SINATHING TERMINUS- MPUNGOSE (KPE0018) VIA MPUNGOSE, SINATHING, DAMBUZA, SITEBHSINI, MR7, EDENDALE, LONGMARKET, RETIEF, PIETERMARITZ TO SLATTER STREET TAXI TERMINAL (KP@023). OUTBOUND FROM: SLATTER STREET TAXI TERMINAL (KP@023) VIA PIETERMARITZ, WEST STREET BUS/ TAXI STATION, WEST LOOP, EDENDALE, MR, SITEBHSINI, DAMBUZA, SINATHING, MPUNGOSE TO SINATHING TERMINUS (KP@018).					
	Applicant: J MTUNGWA ID NO. 6404010384087 Association: SINATHING TAXI ASSOCIATION Existing Licence Holder: NOT APPLICABLE ID NO. NOT APPLICABLE Type of application: NEW OPERATING LICENCE Vehicle Type: MINIBUS Region: UMGUNGUNDLOVU 22068T22068T00053673 - SINATHING TO RETIEF STREET TERMINAL INBOUND FROM: SINATHING TERMINUS? MPUNGOSE (KPE0018) VIA MPUNTO RETIEF STREET TERMINAL (KPC0022) OUTBOUND FROM: RETIEF STREET TERMINAL (KPC0022) VIA RETIEF, PIETMRY, SITEBHSINI, DAMBUZA, SINATHING, MPUNGOSE TO SINATHING TERMINAL INBOUND FROM: SINATHING TERMINUS- MPUNGOSE (KPE0018) VIA MPUNTO RETIEF, PIETERMATIZ TO SLATTER STREET TAXI TERMINAL (KPC0023). OUTBOUND FROM: SINATHING TERMINUS- MPUNGOSE (KPE0018) VIA MPUNTO RETIEF, PIETERMARITZ TO SLATTER STREET TAXI TERMINAL (KPC0023). OUTBOUND FROM: SLATTER STREET TAXI TERMINAL (KPC0023).	Applicant: J MTUNGWA ID NO. 6404010384087 Association: SINATHING TAXI ASSOCIATION Existing Licence Holder: NOT APPLICABLE ID NO. NOT APPLICABLE Type of application: NEW OPERATING LICENCE 8) Vehicle Type: MINIBUS 10) Region: UMGUNGUNDLOVU 22068T22068T00053673 - SINATHING TO RETIEF STREET TERMINAL INBOUND FROM: SINATHING TERMINUS? MPUNGOSE (KPE0018) VIA MPUNGOSE, SI TO RETIEF STREET TERMINAL (KPC0022) OUTBOUND FROM: RETIEF STREET TERMINAL (KPC0022) VIA RETIEF, PIETERMARIMARY, SITEBHSINI, DAMBUZA, SINATHING, MPUNGOSE TO SINATHING TERMINUS- M 22068T22068T00053675 - SINATHING TO SLATTER STREET TAXI TERMINAL INBOUND FROM: SINATHING TERMINUS- MPUNGOSE (KPE0018) VIA MPUNGOSE, SIN RETIEF, PIETERMARITZ TO SLATTER STREET TAXI TERMINAL (KPC0023). OUTBOUND FROM: SINATHING TERMINUS- MPUNGOSE (KPE0018) VIA MPUNGOSE, SIN RETIEF, PIETERMARITZ TO SLATTER STREET TAXI TERMINAL (KPC0023). OUTBOUND FROM: SLATTER STREET TAXI TERMINAL (KPC0023) VIA PIETERMARITZ			

CONTINUES ON PAGE 130 - PART 2



KwaZulu-Natal Province KwaZulu-Natal Province Isifundazwe saKwaZulu-Natali

Provincial Gazette • Provinsiale Koerant • Igazethi Yesifundazwe

(Registered at the post office as a newspaper) • (As 'n nuusblad by die poskantoor geregistreer) (Irejistiwee njengephephandaba eposihhovisi)

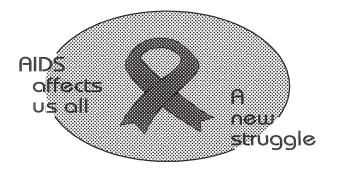
PIETERMARITZBURG

Vol. 13

15 AUGUST 2019 15 AUGUSTUS 2019 15 KUNCWABA 2019 No. 2110

Part 2 of 2

We all have the power to prevent AIDS



Prevention is the cure

AIDS HEWUNE

0800 012 322

DEPARTMENT OF HEALTH

N.B. The Government Printing Works will not be held responsible for the quality of "Hard Copies" or "Electronic Files" submitted for publication purposes







LGKZNG17-2019-JUL

REGION: ALL

Application Number: APP0113880 1)

Applicant: NONDWENI BUS SERVICE TRUST 3) ID NO. IT379/1996/PMB

Association: NOT AVAILABLE

Gazette Number: LGKZNG17-2019-JUL 2)

Applicant Address: 4) P.O BOX 1666 VRYHEID

3100

Existing Licence Holder: NOT APPLICABLE 5)

ID NO. NOT APPLICABLE

Existing Licence Holder Address: 6)

NOT APPLICABLE

7) Type of application: NEW OPERATING LICENCE

9) Vehicle Type: BUS 8) Operating Licence Number: LGKZN0301000278

10) 1 X 70 (SEATED) + 25 (STANDING)

Region: UTHUKELA 11)

12.1 KZNNRCBC601NS118129 - KZNNRCBC601NS118129

PERSONS AND THEIR PERSONAL EFFECTS OVER THE FOLLOWING ROUTES:

ROUTE 104/1: NONDOWENI-VRYHEID

FORWARD: DEPART NONDOWENI TOWNSHIP (NQUTU DISTRICT) ALONG ROAD36 TO JUNCTION OF ROAD 16, TURN LEFT INTO AND PROCEED ALONG ROAD 16 VIA MHLUNGWANE AND MODIFONTEIN (VRYHEID DISTRICT) INTO VRYHEID WHERE ROAD 16 BECOMES WEST STREET, PROCEED ALONG WEST STREET TO CHURCH STREET, TURN RIGHT INTO AND PROCEED ALONG CHURCH STREET TO PRESIDENT STREET, TURN RIGHT INTO AND PROCEED ALONG UTRECHT STREET TO MASON STREET BUS TERMINUS, VRYHEID. THEN FURTHER ALONG UTRECHT STREET, TURN RIGHT INTO VAN RIEBEEK STREET, LEFT INTO CHURCH STREET TO THE BUS TERMINUS OPPOSITE THE RAILWAY STATION, VRYHEID.

RETURN: REVERSE OF FORWARD JOURNEY

NOTE: ROUTE TO BE FOLLOWED IN KWA ZULU TOWNLAND AREAS AS DIRECTED BY THAT RESPECTIVE LOCAL AUTHORITY. TARIFF: AS PER SCALE OF CHARGES LAID DOWN IN APPROVED TARIFF BOOK.

ROUTE 104/2: PRINCE IMPERIAL-VRYHEID

FORWARD: DEPART PRINCE IMPERIAL GRAVE (NQUTU DISTRICT) ALONG UNNUMBERED ROAD TO JUNCTION OF ROAD16 AT MHLUNGWANE. TURN LEFT INTO AND PROCEED ALONG ROAD 16 VIA MOOIFONTEIN (VRYHEID DISTRICT) INTO VRYHEID WHERE ROAD 16 BECOMES WEST STREET, PROCEED ALONG WEST STREET TO CHURCH STREET, TURN RIGHT INTO CHURCH STREET TO PRESIDENT STREET, LEFT INTO PRESIDENT STREET, LEFT INTO PRESIDENT STREET, LEFT INTO PRESIDENT STREET TO UTRECHT STREET, RIGHT INTO UTRECHT STREET TO WASON STREET BUS TERMINUS, VRYHEID. THEN FURTHER ALONG UTRECHT STREET, TURN RIGHT INTO VAN RIEBEEK STREET, LEFT INTO CHURCH STREET TO THE BUS TERMINUS OPPOSITE THE RAILWAY

RETURN: REVERSE OF FORWARD JOURNEY. NOTE: ROUTE TO BE FOLLOWED IN KWA ZULU TOWNLAND AREAS AS DIRECTED BY THAT LOCAL AUTHORITY. TARIFF: AS PER SCALE OF CHARGES LAID DOWN IN APPROVED TARIFF BOOK.

ROUTE 104/3:

NONDWENI-VRYHEIDVIA SPUR D237

FORWARD:

FORWARD. DEPART NONDWENI TOWNSHIP, MAGISTERIAL DISTRICT OF NQUTU VIA CIRCLE ROAD IN NONDWENI TOWNSHIP TO INTERSCTION WITH ROAD 36, TURN RIGHT AND PROCEED ALONG ROAD 36 TO SE-FIVE, TURN RIGHT

CIRCLE ROAD IN NONDWENI TOWNSHIP TO INTERSCTION WITH ROAD 36, TURN RIGHT AND PROCEED ALONG ROAD 36 TO SE-FIVE, TURN RIGHT ALONG EXISTING ROAD TO EXISTING TERMINUS IN SE-FIVE, TURN AROUND AND RETURN TO ROAD 36, TURN RIGHT AND PROCEED ALONG ROAD 36 TO INTERSECTION WITH ROAD 16, TURN LEFT AND PROCEED ALONG ROAD 16 TO INTERSECTION WITH SPUR ROAD D237, TURN LEFT AND PROCEED ALONG ROAD D237 TO THE POINT WHERE IT INTERSECTS AN UNNUMBERED ROAD. TURN LEFT ALONG LEFT OF THIS UNNUMBERED ROAD AND PROCEED FORTKMS, (TO NEAR LANGA'S KRAAL), TURN AROUND AND PROCEED BACK ALONG UNNUMBERED ROAD PAST INTERSECTION WITH D237 ALONG RIGHT LEG FOR APPROXIMATELY 6,3 KMS TO EXISTING TURNING POINT NEAR MANYATHIS STORE, TURNAROUND AND RETURN TO D237, TURN LEFT AND PROCEED ALONG ROAD 16, TURN LEFT AND PROCEED ALONG ROAD 16 WHICH SECOMES WEST STREET, VRYHEID, PROCEED ALONG WEST STREET TO CHURCH STREET, TURN RIGHT INTO CHURCH STREET TO THE MASON STREET BUS RANK, VRYHEID, MAGISTERIAL DISTRICT OF VRYHEID.

RETURN: REVERSE OF FORWARD JOURNEY

NOTE: ROUTES IN TOWN AND TOWNLANDS AS DIRECTED BY RESPECTIVE LOCAL AUTHORITIES.

TARIFF: AS PER SCALE OF CHARGES LAID DOWN IN APPROVED TARIFF BOOK.

ROUTE 104/5: NONDWENI-NQUTU

FORWARD: DEPART BUS RANK NONDWENI, MAGISTERIAL DISTRICT OF NQUTU ALONG ROAD36 TO THE BUS RANK NQUTU, MAGISTERIAL DISTRICT OF NQUTU

RETURN: REVERSE OF FORWARD JOURNEY.

NOTE: ROUTES IN TOWNLANDS AS DIRECTED BY RESPECTIVE LOCAL AUTHORITIES.

TARIFF: AS PER SCALE OF CHARGES LAID DOWN IN APPROVED TARIFF BOOK.

ROUTE 104/6: NONDWENI-NQUTU

FORWARD: DEPART BUS RANK, NONDWENI, MAGISTERIAL DISTRICT OF NQUTU ALONG ROAD36 TO BUS RANK NQUTU, MAGISTERIAL DISTRICT OF

NQUTU.



LGKZNG17-2019-JUL

REGION: ALL

RETURN: REVERSE OF FORWARD JOURNEY.

NOTE: ROUTES IN TOWNLANDS AS DIRECTED BY RESPECTIVE LOCAL AUTHOROTIES.

TARIFF: AS PER SCALE OF CHARGES LAID DOWN IN APPROVED TARIFF BOOK.

ROUTE 104/7: NONDWENI TO MAHLABATINI

FORWARD: DEPART NONDWENI BUS TERMINUS, NQUTU DISTRICT ALONG ROAD36/2 TO NQUTU, FROM NQUTU PROCEED ALONG ROAD 291 TO JUNCTION WITH ROAD 16, TURN LEFT ONTO AND PROCEED ALONG 16 TO JUNCTION WITH ROAD 288, TURN RIGHT ONTO AND PROCEED ALONG ROAD 288 TO JUNCTION WITH ROAD 50, PROCEED ALONG ROAD 50 TO JUNCTION WITH ROAD 48, TURN LEFT ONTO AND PROCEED ALONG ROAD 48 TO JUNCTION WITH ROAD 250, TURN LEFT ONTO AND PROCEED ALONG ROAD 250 TO JUNCTION WITH ROAD 47/3, TURN RIGHT ONTO AND PROCEED ALONG ROAD 47/3 TO THE JUNCTION WITH ROAD 52, TURN LEFT ONTO ROAD 52 AND PROCEED TO THE INTERSECTION WITH ROAD ZM 456 AND PROCEED ALONG ZM 456 TO JUNCTION BY THE ROAD 52, TURN RIGHT ONTO AND PROCEED ALONG ROAD 52 TO MAHLABATINI DISTRICT. RETURN ALONG ROAD ZM456 TO JUNCTION WITH ROAD 52, TURN RIGHT ONTO AND PROCEED ALONG ROAD 52 TO MAHLABATINI BUS TERMINUS.

RETURN: REVERSE OF FORWARD JOURNEY

SUBJECT TO THE CONDITION THAT ON EITHER THE FORWARD OR RETURN TRIP, PASSENGERS PICKED UP IN NONDWENI SHALL NOT BE SET DOWN IN NOUTU, OR PASSENGERS PICKED UP IN NOUTU SHALL NOT BE SET DOWN IN NONDWENI. AND FURTHER THAT ON EITHER THE FORWARD OR RETURN TRIP, PASSENGERS PICKED UP IN ULUNDI SHALL NOT BE SET DOWN IN MAHLABATINI, OR PASSENGERS PICKED UP IN MAHLABATINI SHALL NOT BE SET DOWN IN ULUNDI.

TARIFF: AS PER SCALE OF CHARGES LAID DOWN IN APPROVED TARIFF BOOK

ROUTE 109/1 NEWCASTLE-NQUTU

FORWARD: DEPART NEWCASTLE BUS TERMINUS (NEWCASTLE DISTRICT) ALONG CHURCH STREET, TURN LEFT INTO VOORTRKKER STREET TO KIRKLAND STREET TO ALLEN STREET, TURN LEFT INTO ALLENSTREET WHICH BECOMES N, PROCEED ALONG THE N1 TO THE JUNCTION OF ROAD 37, TURN RIGHT INTO AND PROCEED ALONG ROAD37 VIA KROMELLEMBOOG (UTRCHT DISTRICT), BOSHOFFVLEI TO UTRECHT, TURN LEFT INTO VOOR STREET TO VAN ROOYEN STREET, TURN LEFT INTO HOOG STREET AND PROCEED TO BUS TERMINUS UTRECHT. THEN FUTHER ALONG HOOG STREET TO VAN ROOYEN STREET, TURN LEFT INTO AND PROCEED ALONG VAN ROOYEN STREET TO JUNCTION OF ROAD 41, TURN LEFT INTO AND PROCEED ALONG ROAD41 VIA SANDSPRUIT, GROOTHOEK AND SPARTELSPRUIT TO INTERSECTION OF ROADS 34 AND 54 AT BLOODRIVER (VRYHEID DISTRICT) THEN PROCEED ALONG ROAD54 VIA NKANDE (NQUTU DISTRICT) AND NCECENI TO BUS TERMINUS IN CHANNEL STREET, NQUTU (NQUTU DIOSTRICT).

RETURN: REVERSE OF FORWARD JOURNEY

NOTE: ROUTE TO BE FOLLOWED IN KWA ZULU TOWNLAND AREAS AS DIRECTED BY THAT RESPECTIVE LOCAL AUTHORITY.

TARIFF: AS PER SCALE OF CHARGES LAID DOWN IN APPROVED TARIFF BOOK.

ROUTE 109/2 BLOODRIVER-NQUTU

FORWARD: DEPART BLOODRIVER (VRYEID DISTRICT) ALONG ROAD54 VIA NKANDE (NQUTU DISTRICT) AND NCECENI TO NQUTU WHERE ROAD54 BECOMES CHANNEL STREET, PROCEED ALONG CHANNEL STREET TO NQUTU BUS TERMINUS (NQUTU DISTRICT).

RETURN: REVERSE OF FORWARD JOURNEY

NOTE: ROUTE TO BE FOLLOWED IN KWA ZULU TOWNLANDS AS DIRECTED BY THAT LOCAL AUTHORITY. TAFIFF: AS PER SCALE OF CHARGES LAID DOWN IN APPROVED TARIFF BOOK.

ROUTE 109/3 NEWCASTLE-EMPANGEN

FORWARD: DEPART NEWCASTLE BUS TERMINUS (NEWCASTLE DISTRICT) ALONG CHURCH STREET, TURN LEFT INTO VOORTREKKER STREET TO KIRKLAND STREET, TURN LEFT INTO KIRKLAND STREET TO ALLEN STREET, TURN LEFT INTO ALLEN STREET WHICH BECOMES N, PROCEED ALONG THE N1 TO THE JUNCTION OF ROAD 37, TURN RIGHT INTO AND PROCEED ALONG ROAD 37 VIA KROMELLEMBOOG (UTRCHT DISTRICT), BOSHOFFVLEI TO UTRCHT, TURN LEFT INTO VOOR STREET TO VAN ROOYEN STREET TO HOOG STREET, TURN LEFT INTO HOOG STREET AND PROCEED TO BUS TERMINUS UTRECHT. THEN FUTHER ALONG HOOG STREET TO VAN ROOYEN STREET, TURN LEFT INTO AND PROCEED ALONG VAN ROOYEN STREET TO JUNCTION OF ROAD41, TURN LEFT INTO AND PROCEED ALONG ROAD41VIA SANASPRUIT, GROOTHOEK AND SPARTELSPRUIT TO INTERSECTION OF ROAD5 34 AND 54 AT BLOODRIVER (VRYHEID DISTRICT) THEN PROCEED ALONG ROAD54 VIA NKANDE (NQUTU DISTRICT) AND NCECENI TO BUS TERMINUS IN CHANNEL STREET, NQUTU (NQUTU DISTRICT). DEPART NQUTU ANDPROCEED ALONG ROAD 291 VIA FORT LOUIS TO THE INTERSECTION WITH ROAD 48. PROCEED ALONG ROAD 48 VIA BABANANGO TO THE INTERSECTION WITH ROAD 227, PROCEED ALONG ROAD 227 VIA KWA MAGWAZA HOSPITAL TO THE INTERSECTION WITH ROAD 393. PROCEED ALONG ROAD 47 TO MELMAOTH. DEPART MELMOTH AND PROCEED ALONG ROAD 47 TO MELMAOTH. DEPART MELMOTH AND PROCEED ALONG ROAD 47 TO THE INTERSECTION WITH ROAD 393. PROCEED ALONG ROAD 393 VIA NKWALENI TO THE INTERSECTION WITH ROAD 230. PROCEED ALONG ROAD 230 TO EMPANGENI AND PROCEED TO THE EMPANGENI BUS TERMINUS.

RETURN: REVERSE OF FORWARD JOURNEY

NOTE: ROUTE IN KWA ZULU TOWNLAND AREAS AND LOCAL AUTHORITY AREAS AS DIRECTED BY THAT RESPECTIVE LOCAL AUTHORITY.

TARIFF: AS PER SCALE OF CHARGES LAID DOWN IN APPROVED TARIFF BOOK. DISTANCE: 343 KILOMETRES

ROUTE 111/1: NKONJANE-NQUTU

FORWARD: DEPART NKONJANE (NQUTU DISTRICT) ALONG ROAD199 TO JUNCTION OF ROAD 54, TURN RIGHT INTO AND PROCEED ALONG ROAD54 VIA NDINDINI TO NQUTU WHERE ROAD 54 BECOMES CHANNEL STREET, PROCEED ALONG CHANNEL STREET TO BUS TERMINUS NQUTU.

RETURN: REVERSE OF FORWARD JOURNEY.

NOTE: ROUTE TO BE FOLLOWED IN KWA ZULU TOWNLAND AREAS AS DIRECTED BY LOCAL AUTHORITY.

TARIFF: AS PER SCALE OF CHARGES LAID DOWN IN APPROVED TARIFF BOOK.



LGKZNG17-2019-JUL

REGION: ALL

ROUTE112/4 KWA KHANYILE TO VRYHEID VIA NKANDLA FORT LOUIS AND BARKLESIDE FORWARD: DEPART CHIEF KHANYILES COURT HOUSE SITUATED IN NKANDLA DISTRICT ALONG ROAD ZM332 TO JUNCTION OF ROAD 50/2 TURN FORWARD: DEPART CHIEF KHANYILES COURT HOUSE STUALED IN NRANDLA DISTRICT ALONG ROAD 2M332 TO JUNCTION OF ROAD 50/2 TORN
RIGHT INTO AND PROCEED ALONG ROAD 50/2 TO NKANDLA BUS TERMINUS, TURN AROUND AND RETURN ALONG ROAD50/2 TO JUNCTION OF ROAD
223 AND ROAD 50/3, TURN LEFT INTO AND PROCEED ALONG ROAD50/2 VIA FORT LOUIS TO JUNCTION OF ROAD 48, TURN LEFT INTO AND PROCEED
ALONG ROAD 48 TO JUNCTION OF ROAD 50/4, TURN RIGHT INTO AND PROCEED ALONG ROAD50/4 TO JUNCTION OF ROAD 16/4, TURN RIGHT INTO
AND PROCEED ALONG ROAD 16/4 (VRYHEID DISTRICT), VIA BARKLEYSIDE, WHICH BECOMES WEST STREET, VRYHEID, PROCEED ALONG WEST
STREET TO CHURCH STREET, TURN RIGHT INTO AND PROCEED ALONG CHURCH STREET TO PRESIDENT STREET, TURN RIGHT INTO UTRECHT
STREET, TURN RIGHT INTO AND PROCEED ALONG UTRECHT STREET TO MASON STREET BUS TERMINUS, VRYHEID. THEN FURTHER ALONG UTRECHT STREET, TURN RIGHT INTO VAN RIEBEECK STREET LEFT INTO CHURCH STREET TO THE BUS TERMINUS OPPOSITE THE RAILWAY STATION, VYRHEID

RETURN: REVERSE OF FORWARD JOURNEY.

NOTE: ROUTE TO BE FOULOWED IN TOWN AND TOWNLAND AREAS AS DIRECTED BY RESPECTIVE AUTHORITY

PROVIDED THAT NO PASSENGERS SHALL BE PICKED UP OR SET DOWN ON ROAD50/3.

TARIFF: AS PER SCALE OF CHARGES LAID DOWN IN APPROVED TARIFF BOOK.

ROUTE 119/1 DUNDEE TO VYRHEID

FORWARD: DEPART DUNDEE BUS RANK, DUNDEE IN THE MAGISTERIAL DISTRICT OF DUNDEE, AND PROCEED ALONG VICTORIA STREET AND ROAD34 VIA TALANA, SPRINGFIELD, DE JAGERSDRIFT, KINGSLEY, BLOODRIVER JUNCTION, SCHEEPERSNEK, STILWATER AND CONTINUE TO VRYHEID WHERE ROAD 34 BECOMES KERK STREET, CONTINUE ALONG KERK STREET, TURN LEFT INTO PRESIDENT STREET, RIGHT INTO UTRECHT STREET TO THE MASON STREETY BUS RANK, VRYHEID.

RETURN: REVERSE OF FORWARD JOURNEY. NOTE: ROUTES IN TOWNS TO BE FOLLOWED AS DIRECTED BY RESPECTIVE LOCAL AUTHORITIES. SUBJECT TO THE CONDITION THAT ON THE FORWARD JOURNEY FROM DUNDEE TO VRYHEID:

1. NO PASSENGERS PICKED UP IN DUNDEE SHALL BE SET DOWN ON ROAD 34 PRIOR TO REACHING THE JUNCTION OF ROAD 34 AND ROAD 36, NOR SHALL ANY PASSENGERS BE SET DOWN AT BLOODRIVER.

2. NO PASSENGERS SHALL BE PICKED UP AT OR AFTER BLOODRIVER.

SUBJECT TO THE CONDITION THAT ON THE RETURN JOURNEY FROM VRYHEID TO DUNDEE:

1. NO PASSENGERS SHALL BE SET DOWN BEFORE REACHING BLOODRIVER. 2. NO PASSENGERS SHALL BE PICKED UP AT BLOODRIVER. 3. NO PASSENGERS SHALL BE PICKED UP AFTER REACHING THE JUNCTION OF ROADS34 AND 36.

TARIFF: AS PER SCALE OF CHARGES LAID DOWN IN APPROVED TARIFF BOOK

ROUTE 120: VRYHEID TO DURBAN VIA DENNY DALTON

FORWARD: DEPART RAILWAY STATION BUS TERMINUS, STRETCH CRESCENT, VRYHEID, MAGISTERIAL DISTRICT OF VRYHEID, PROCEED ALONG STRETCH CRESCENT TO SUID STREET TO 00S STREET AND CONTINUE ALONG OOS STREET WHICH BECOMES ROAD47 AND CONTINUE ALONG ROAD 47 TO THE INTERSECTION WITH ROAD 47 AND ROAD 573, PROCEED ALONG ROAD ROAD 573 TO THE INTERSECTION WITH ROAD ZD 1826. PROCEED ALONG ROAD ZD 1826 TO CHIEF KRAAL AT MPUNGAMHLOPHE. RETURN ALONG ROAD ZD1826 TO THE INTERSECTION WITH ROAD 573, CONTINUE ALONG ROAD 573 TO THE INTERSECTION WITH ROAD 47 CONTINUE ALONG ROAD 47 VIA MELMOTH, ESHOWE AND GINGINDLOVU TO THE INTERSECTION WITH ROAD 2. PROCEED ALONG ROAD 2 TO THE INTERSECTION WITH THE N2. CONTINUE ALONG THE N2 WHICH BECOMES THE OUTER RING ROAD AND PROCEED ALONG THE OUTER RING ROAD TO THE WESTERN FREE WAY. PROCEED ALONG THE WESTERN FREE WAY TO OLI DUTCH ROAD. PROCEED ALONG OLD DUTCH ROAD TO CENTENARY ROAD AND CONTINUE TO THE CENTENARY ROAD BUS RANK

RETURN: DEPART CENTENARY ROAD BUS RANK AND PROCEED ALONG CENTENARY ROAD, MARKET ROAD, LEOPOLD STREET AND CANNONGATE ROAD TO THE WESTERN FREE WAY AND THEN RETURN TO VRYHEID AS THE INWARD JOURNEY TO THIS POINT.

NOTE: ROUTES IN LOCAL AUTHORITY AND/OR TOWNLAND AREAS AS PRESCRIBED BY THE RELEVANT LOCAL AUTHORITY. TARIFF: SEE TARIFF STRUCTURE PART"LLL"

ROUTE 121: VRYHEID TO DURBAN VIA BABANANGO

FORWARD: DEPART MASON STREET BUS RANK, VRYHEID VIA UTRECHT, PRESIDENT, CHURCH AND WEST STREET WHICH BECOME ROADI6 TO THE INTERSECTION WITH ROAD 50. PROCEED ALONG ROAD 50 TO THE INTERSECTION WITH ROAD 291. PROCEED ALONG ROAD 291 TO THE INTERSECTION WITH ROAD 48. PROCEED ALONG ROAD 48 VIA BABANABANGO TO THE INTERSECTION WITH ROAD 47. TURN LEFT ALONG ROAD47 VIA MELMOTH, ESHOWE, AND GINGINDLOVU TO THE INTERSECTION WITH ROAD 2. PROCEED ALONG ROAD 2 TO THE INTERSECTION WITH THE NZ. PROCEED ALONG THE NZ WHICH BECOMES THE OUTER RING ROAD AND CONTINUE TO THE WESTERN FREE WAY. PROCEED ALONG THE WESTERN FREE WAY TO OLD DUTCH ROAD. PROCEED ALONG OLD DUTCH ROAD TO CENTENARY ROAD TO CENTENARY ROAD AND CONTINUE TO THE TO THE CENTENARY ROAD BUS RANK.

RETURN: DEPART CENTENARY BUS RANK AND PROCEED ALONG CENTENARY ROAD, MARKET ROAD, LEOPOLD STREET AND CANNONGATE ROAD TO THE WESTERN FREE WAY AND THEN RETURN TO VRYHEID AS PER THE INWARD JOURNEY TO THIS POINT.

NOTE: ROUTES IN LOCAL AUTHORITY AND/OR TOWNLAND AREAS AS PRESCRIBED BY RELEVANT LOCAL AUTHORITY. TARIFF: SEE TARIFF STRUCTURE PART"111"

ROUTE 126: NONGOMA TO DURBAN AND RETURN

FORWARD: DEPART NONGOMA BUS RANK, NONGOMA, AND PROCEED ALONG ROAD52 VIA MAHLABATINI TO THE INTERSECTION WITH ROAD52 AND ROAD 47. CONTINUE ALONG ROAD 47 VIA MELMOTH, ESHOWE, GINGINDLOVU TO THE INTERSECTION WITH ROAD 2. PROCEED ALONG ROAD 2 TO THE INTERSECTION WITH THE N2 AND PROCEED ALONG THE N2 WHICH BECOMES THE OUTER RING ROAD TO THE WESTERN FREE WAY.PROCEED ALONG THE WESTERN FREE WAY TO OLD DUTCH ROAD, PROCEED ALONG OLD DUTCH ROAD INTO CENTENARY ROAD AND PROCEED TO THE CENTENARY ROAD BUS RANK.

RETURN: DEPART CENTENARY ROAD BUS RANK ALONG CENTENARY ROAD, MARKET ROAD, LEOPOLD STREET, CANNONGATE ROAD TO THE WESTERN FREE WAY AND RETURN TO NONGOMA AS PER THE FORWARD JOURNEY UP TO THIS POINT.
NOTE: ROUTES IN LOCAL AUTHORITY AND/OR TOWNLAND AREAS AS PER PRESCRIBED BY THE RELEVANT LOCAL AUTHORITY.
TARIFF: SEE TARIFF STRUCTURE PART"111"

ROUTE 130 NEWCASTLE-MELMOTH

FORWARD: DEPART NEWCASTLE BUS TERMINUS, MAGISTERIAL DISTRICT OF NEWCASTLE PROCEED ALONG CHURCH STREET, TURN LEFT INTO



LGKZNG17-2019-JUL

REGION: ALL

VOORTREKKER STREET TO KIRKLAND STREET, TURN LEFT INTO KIRKLAND STREET TO ALLEN STREET, TURN LEFT INTO ALLEN STREET WHICH BECOMES ROAD 23 AND PROCEED ALONG ROAD 23 TO THE JUNCTION OF ROAD 34, TURN RIGHT INTO AND PROCEED ALONG ROAD 34 VIA KROMELLEMBOOG (UTRCHT DISTRICT), BOSHOFFVLEI TO UTRECHT, TURN LEFT INTO VOOR STREET AND PROCEED TO THE INTERSECTION WITH VAN ROOYEN STREET, TURN RIGHT INTO VAN ROOYEN STREET AND PROCEED TO THE BUS TERMINUS IN UTRECHT. THEN PROCEED ALONG HOOG STREET TO VAN ROOYEN STREET, TURN LEFT INTO HOOG STREET AND PROCEED ALONG VAN VAN ROOYEN STREET TO THE JUNCTION OF ROAD34, TURN LEFT INTO AND PROCEED ALONG ROAD 34 VIA SANDSPRUIT, GROOTHOEK AND SPARTLSPRUIT TO THE INTERSECTION OF ROADS34 AND 45 AT BLOODRIVER (UTRECHT DISTRICT) PROCEED ALONG ROAD54 VIA NKANDA (NQUTU DISTRICT) AND NCECENI TO BUS TERMINUS IN CHANNEL STREET, NQUTU, MAGISTERIAL DISTRICT OF NQUTU. FROM THE BUS TERMINUS IN NQUTU TURN LEFT INTO AND PROCEED ALONG ROAD 21 VIA SILUTSHANE TO THE JUNCTION WITH ROAD 48. CONTINUE ALONG ROAD 48 TO BABANANGO (BABANANGO DISTRICT) AND PROCEED VIA KATAGA AND OAKDALE (MTONJANENI DISTRICT) TO THE JUNCTION WITH ROAD47, TURN RIGHT INTO AND CONTINUE ALONG ROAD 47 TO THE BUS TERMINUS IN MELMOTH, MAGISTERIAL DISTRICT OF MTONJANENI.

RETURN: REVERSE OF FORWARD JOURNEY. NOTE: ROUTES IN TOWNS AND TOWNLANDS AS DIRECTED BY LOCAL AUTHORITIES. TARIFF: AS PER APPROVED SCALE OF CHARGES. ADDITIONAL SERVICES IN ACCORDANCE WITH PASSENGER DEMAND

ROUTE 501: VRYHEID TO JOHANESBURG AND RETURN

FORWARD: DEPART MASON STREET BUS RANK IN VRYHEID. CONTINUE ALONG MASON STREET, UTRECHT STREET, PRESIDENT STREET TO CHURCH STREET WHICH BECOMES ROAD 34 AND CONTINUE ALONG ROAD 34 TO THE INTERSECTION WITH ROAD 41. TURN RIGHT AND PROCEED ALONG ROAD 41 VIA UTRECHT TO THE INTERSECTION WITH ROAD 1. PROCEED ALONG ROAD 1 VIA VOLKSRUST WHICH BECOMES ROUTE 23 VIA STANDERTON TO THE NS. PROCEED ALONG THE N3 TO M2 WEST, RISSIK STREET OFF-RAMP RISSIK STREET, LEFT INTO JEPPE STREET TO THE TERMINUS IN JEPPE AND WEST STREETS.

RETURN: FROM THE TERMINUS AT JEPPE AND WEST STREETS ALONG JEPPE STREET. LEFT INTO GOCH STREET, LEFT INTO MAIN ROAD WHICH BECOMES MARKET STREET, RIGHT INTO SIMMONDS STREET, LEFT ACROSS VILLAGE ROAD INTO THE ME EAST AND RETURN VIA THE SAME ROUTE. SUBJECT TO THE CONDITION THAT NO PASSENGERS BE PICKED UP OR SET DOWN AT ANY POINT OTHER THAN MASON STREET BUS RANK IN VRYHEID AND THE TERMINUS AT JEPPE AND WST STREES IN JOHANNESBURG.

TARIFF: AS PER SCALE OF CHARGES LAID DOWN IN APPROVED TARIFF BOOK DISTANCE: 402 KILOMETRES

SUBJECT TO THE CONDITION THAT NOT MORE THAN TWO BUSES BE USED AT THE SAME TIME

ORGINISED PARTIES

PERSONS WHO HAVE ORGINISED THEMSELVES INTO A GROUP AND THEIR PERSONAL EFFECTS:

1. PERSONS WHO HAVE ORGINISED THEMSELVES INTO A GROUP AND THEIR PERSONAL EFFECTS.
FROM POINTS WITHIN A RADIUS OF 120 (ONE HUNDRED AND TWENTY) KILOMETERS FROM THE GENERAL POST OFFICE IN VRYHEID (EXCLUDING THE MAGISTERIAL DISTRICT OF PAULPIETERSBURG) TO POINTS WITHIN A RADIUS OF480 (FOUR HUNDRED AND EIGHTY) KILOMETERS FROM THE GENERAL POST OFFICE IN VRYHEID AND RETURN FROM POINTS WITHIN A RADIUS OF480 (FOUR HUNDRED AND EIGHTY) KILOMETERS FROM THE GENERAL POST OFFICE IN VRYHEID TO POINTS WITHIN A RADIUS OF120 (ONE HUNDRED AND TWENTY) KILOMETERS FROM THE GENERAL POST

SUBJECT TO THE CONDITION THAT THE CONVEYANCE OF SUCH A GROUP OF PERSONS MAY ONLY BE UNDERTAKEN IF THE SAME GROUP OF PERSONS UNDERTAKE THE FORWARD AND THE RETURN JOURNEY AS A PARTY FOR THE EXCLUSIVE MUTUAL PURPOSE OF ATTENDING ONE OR MORE OF THE FOLLOWING OCCASIONS:

1) A WEDDING:

2) A SIGHTSEEING TRIP; AND 3) A SPORT MEETING, EITHER AS COMPETITORS OR AS SPECTATORS;

2. SCHOLARS ON EDUCATIONAL TOURS, FROM SCHOOL WITHIN THE MAGISTERIAL DISTRICTS OF VRYHEID, DUNDEE, NEWCASTLE, DANNHAUSER, GLENCOE, UTRECHT AND NGOTSHE TO POINTS OF INTEREST WITHIN THE REPUBLIC OF SOUTH AFRICA AND RETURN, PROVIDED THAT NO SCHOLARS BE PICKED UP OR SET DOWN EN ROUTE AND, PROVIDED THAT THE SAME SCHOLARS BE RETURNED TO THE POINTS OF EMBARKATION. NOT MORE THAN 26 (TWENTY SIX) VEHICLES TO BE USED AT ANY ONE TIME.

3. WEDDING AND CHURCH AND PICNIC PARTIES OVERWITHIN EXISTING APPROVED ROUTES, AREAS AND IN ACCORDANCE WITH EXISTING

APPROVED TIMETABLES, SCALE OF CHARGES AND CONDITIONS. NOT MORE THAN 14 VEHICLES TO BE USED AT ANY ONE TIME

CONTRACT ZNT1125/98T - NONDWENI VRYHEID SERVICES

ROUTE DESCRIPTIONS - VALID UNTIL 2003/12/31

ROUTES 104/1.2.3 AND ROUTE 033 & 034

ROUTE - 01-201-01 VRYHEID TO NDLULAMITHINI DIRECT 63,0KMS

ROUTE - 02-201-17

OUTWARD TRIF

DEPART VRYHEID RANK-ALONG P47/1 TO KLIPFONTEIN-RIGHT INTO P463 TO DLIVAL ELATS-LEFT INTO P16/4 TO MHI LINGWANE AND BARKLEY SIDE-RIGHT INTO P36/2-CONTINUE DIRECT TO NDLULAMITHINI AND RETURN TO VRYHEID BY REVERSE ROUTE

ROUTES 104/1.2. AND ROUTE 033 & 034

ROUTE-03-201-01 VRYHEID TO MAPHASWANENI VIA NONDWENI SECTION 5 58.8 KM ROUTE-04-201-17

DEPART VRYHEID RANK-ALONG P47/1 TO KLIPFONTEIN-RIGHT INTO P463 TO DUVAL FLATS-LEFTINTO P16/4 TO MHLUNGWANE AND BARKLEYS SIDE-RIGHT INTO P36/2-LEFT AT FIRST INTERSECTION INTO NONDWENI SECTION5-RIGHT AT END OF ROAD-LEFT AT NEXT INTERSECTION-MAPHASAWENI AND RETURN TO VRYHEID BY REVERSE ROUTE.

ROUTES 104/1 2 AND ROUTE 033 &034

ROUTE-05-201-01 VRYHEID TO NDLULAMITHINI VIA SUPA AND RETURN64,4KM ROUTE-06-201-17

DEPART VRYHEID RANK-ALONG P47/1 TO KLIPFONTEIN-RIGHT INTO P463 TO DUVAL FALTS-LEFT INTO P16/4 TO MHLUNGWANE AND BARKLEYS SIDE-RIGHT INTO P36/2-LEFT AT 2ND INTERSECTION TO SUPA STORE-RIGHT AT INTERSECTION-CONTINUE WITH ROAD UP TO NDLULAMITHINI-RETURN TO VRYHEID BY REVERSE ROUTE



GAZETTE LGKZNG17-2019-JUL

REGION: ALL

ROUTES 104/3 AND ROUTE 031 & 032

ROUTE-01-202-01 VRYHEID TO ESIGONDINI VIA MAHLATHINI AND QWEQWE 59,8KMS

OUTWARD TRIP

DEPART VRYHEID RANK-ALONG P47/1-KLIPFONTEIN-RIGHT INTO P463 TO DUVAL FLATS-LEFT INTO P16/4 TO MABINDA- RIGHT INTO D199 TO MAHLATHINI-LEFT INTO D1303-CONTINUE ALONG ROAD KEEPING LEFT TO QWEQWE-LEFT INTO D1309 TO ESIGONDINI-RETURN TO VRYHEID BY REVERSE ROUTE.

ROUTES 104/3 AND ROUTE 031 & 032

ROUTE-03-202-01 VRYHEID TO SOPHIA VIA MAHLATHINI61.9KMS

OUTWARD TRIP:

DEPART VRYHEID RANK-ALONG P47/1-KLIPFONTEIN-RIGHT INTO P463 TO DUVAL FLATS-LEFT INTO P16/4 TO MABINDA-RIGHT INTO D199 TO MAHLATHINI-LEFT INTO D1303-LEFT AT1ST INTERSECTION CONTINUE TO SOPHIA-RETURN TO VRYHEID BY REVER ROUTE.

ROUTE-05-202-01 VRYHEID TO MHLUNGWANE VIA MAHLATHINI66,0KMS

ROUTE-06-202-20

DEPART VRYHEID RANK-ALONG P47/1-KLIPFONTEIN-RIGHT INTO P463 TO DUVAL FLOATS-LEFT INTO P16/4 TO MABINDA- RIGHT INTO D199 TO MAHLATHINI-LEFT INTO D1303-CONTINUE ALONG ROAD KEEPING LEFT TO QWEQWE-CONTINUE ALONG D1303 TO MHLUNGWANE (T-JUNCTION WITH P16-4)-RETURN TO VRYHEID BY REVERSE ROUTE.

ROUTE-07-202-01

VRYHEID TO SOPHIA VIA ESIGONDINI AND QWEQWE71,9KMS

ROUTE-08-202-18

DUIWARD IRIP.
DEPART VRYHEID RANK-ALONG P47/1-KLIPFONTEIN-RIGHT INTO P463 TO DUVAL FLATS-LEFT INTO P16/4 TO MABINDA-RIGHT INTO D199 TO MAHLATHINI- LEFT INTO D1303-RIGHT AT1ST T-JUNCTION – CONTINUE TO SOPHIA – RETURN TO VRYHEID BY REVERSE ROUTE.

ROUTES 031 & 032

ROUTE-09-202-01

VRYHEID TO QWEQWE VIA ESIGONDINI 61,6KMS ROUTE-10-202-17

OUTWARD TRIP:

DEPART VRYHEID RANK-ALONG P47/1 TO KLIPFONTEIN-RIGHT INTO P463 TO DUVAL FLATS-LEFT INTO P16/4 TO MABINDA-RIGHT INTO D199 TO MAHLATHINI-LEFT INTO D1303-RIGHT AT 1ST INTERSECTION TO D1309 TO ESIGONDINI-LEFT INTO D1303 TO QWEQWE-RETURN TOVRYHEID BY REVERSE ROUTE.

ROUTES 031 & 032

ROUTE-11-202-01

VRYHEID TO ESIGONDINI DIRECT 59,5KMS ROUTE-12-202-17

OUTWARD TRIP:

DEPART VRYHEID RANK-ALONG P47/1 TO KLIPFONTEIN-RIGHT INTO P463 TO DUVAL FLATS-LEFT INTO P16/4 TO MABINDA-RIGHT INTO D199 TO MAHLATHINI-LEFT INTO D1303-RIGHT AT1ST INTERSECTION INTO D1309 TO ESIGINDINI-RETURN TO VRYHEID BY REVERSE ROUTE.



LGKZNG17-2019-JUL

REGION: ALL

Application Number: APP0113883 1)

3) Applicant: SM DLAMINI ID NO. 6210245512081

Association: MTWALUME TAXI ASSOCIATION

Existing Licence Holder: NOT APPLICABLE 5)

ID NO. NOT APPLICABLE

Type of application: NEW OPERATING LICENCE 7)

9) Vehicle Type: MINIBUS

Region: UGU-OGWINI 11)

Applicant Address:

Gazette Number: LGKZNG17-2019-JUL

4) .O BOX 23232 ISIPHINGO 4110

Existing Licence Holder Address: 6) NOT APPLICABLE

8) Operating Licence Number: LGKZN1003000047

10) 1 X 15 (SEATED) + 0 (STANDING)

12.1 2206LS22067A10047684 - MTWALUME TO PORT SHEPSTONE

1.2 FROM MTWALUME TAXI RANK, ALONG OLD MAIN ROAD PORT SHEPSTONE AND HIBBERDENE TURN LEFT INTO HIBBERDENE SPAR TAXI RANK DROP AND PICK UP THEN TURN LEFT INTO PORT SHEPSTONE OLD MAIN ROAD ALONG RIGHT TURN INTO BAISLY STREET RIGHT TURN INTO CONNOR STREET ALONG LEFT TURN INTO REYNOLD STREET ALONG LEFT TURN INTO NELSON MANDELA AVENUE ALONG RIGHT TURN INTO PORT SHEPSTONI

2)

ALONG OLD MAIN ROAD, RIGHT TURN INTO ANGLICAN CHURCH ROAD ALONG LEFT TURN INTO NELSON MANDELA AVENUE ALONG RIGHT TURN INTO PORT SHEPSTONE TAXI RANK OR ALONG MARBURGH ROAD INTO FACTORIES DROP AND PICK BACK INTO PORT SHEPSTONETAXI RANK.

12.2 2206LS22066V10047685 - MTWALUME TO UMZINTO

> FROM MTWALUME ALONG OLD MAIN ROAD UMZINTO RIGHT TURN INTO MTWALUME STATION NO79,LEFT TURN INTO N2 FREEWAY LEFT TURN INTO IFAFA BEACH NO.84 DROP AND PICK UP BACK TO N2 FREEWAY ALONG LEFT TURN INTO PARK RYNIE UMZINTO104 ALONG WEST OF PARK RYNIE TO UMZINTO. RIGHT TURN INTO UMZINTO ALONG LEFT TURN INTO UMZINTO TAXI RANK.

FROM MTWALUME TAXI RANK LEFT TURN INTO UMZINTO OLD MAIN ROAD ALONG LEFT TURN INTO ESPERANZA MAIN ROAD TO UMZINTO ALONG RIGHT INTO UMZINTO MAIN ROAD ALONG RIGHT TURN INTO UMZINTO TAXI RANK OR RIGHT TURN INTO PARK RYNIE OLD MAIN ROAD ALONG SCOTTBURGH HOSPITAL RIGHT TURN INTO SCOTTBURGH HOSPITAL RIGHT TURN INTO SCOTTBURGH TAXI RANK DROP OFF OR ALONG PENNINGTON DROP OFF RENISHAW STATION BACK TO UMZINTO TAXI RANK.

ALONG MAIN ROAD LIMZINTO LEET TURN INTO PARK RYNIE ROAD RIGHT TURN INTO NY EREEWAY ALONG LEET TURN INTO IEAFA BEACH84 DROP BACK INTO N2 FREEWAY LEFT TURN INTO UMZUMBE RIGHT TURN ALONG MTWALUME79 LEFT TURN INTO PORT SHEPSTONE OLD MAIN ROAD ALONG RIGHT TURN INTO MTWALUME TAXI RANK.

RETURN FROM UMZINTO TAXI RANK ALONG MAIN ROAD RIGHT TURN INTO HIBBERDENE OLD MAIN ROAD ALONG RIGHT TURNS MTWALUME TAXI

12.3 22064C22063V00047687 - MTWALUME TO HIBBERDENE

ALONG MTWALUME TAXI RANK TO HIBBERDENE LEFT TURN INTO UMZINTO OLD MAIN ROAD, RIGHT TURN INTO MTWALUME STATION 9 RIGHT TURN INTO N2 FREEWAY ALONG LEFT TURN INTO HIBBERDENE SPAR TAXI RANK.

12.4 22064C22063U00047688 - 1.7 FROM MTWALUME TAXI RANK TO UMZUMBE

ALONG ISIPOFU ROAD P73 ALONG LEFT TURN INTO PEAKSTONE D895, ALONG LEFT TURN MSWILILI D946, ALONG RETURN FROM KWAHLONGWA STORE PICK AND DROP BACK TO MORRISONS CLINIC TAXI RANK D949 LEFT TURN INTO ETSHENI D950 PICK AND DROP ALONG KWAHLONGWA TRIBAL AUTHORITY TO HIBBERDENE.

ALONG KWAHLONGWA TRIBAL AUTHORITY ROAD RIGHT TURN INTO PORT SHEPSTONE OLD MAIN ROAD RIGHT TURN INTO BAISLY STREET ALONG LEFT TURN INTO CONNOR STREET ALONG RIGHT TURN TO REYNOLD STREET ALONG LEFT TURN TO PORT SHEPSTONE TAXI RANK.

USE THE SAME ROUTES AS ABOVE. ALL LOCAL ROUTES DROP AND PICK UPS.

22064C21004R10049099 - MTWALUME TO DURBAN METRO 12.5

FROM MTWALUME TAXI RANK, TURTON, ALONG ISIPOFU ROAD UP TO THE 12 ALONG THE 12, INTO M4 (ALBERT LUTHULI FREEWAY), LEFT INTO MOORE ROAD OFF-RAMP, RIGHT INTO WARWICK AVENUE, LEFT INTO ETNA LANE AND PROCEED TO AN APPROVED TAXI RANK AT THE CORNER OF CANONGATE ROAD AND WARWICK AVENUE AND RETURN AS PERI.1.

FROM AN APPROVED TAXI RANK AT THE CORNER OF WARWICK AVENUE AND CAONGATE ROAD, LEFT INTO WARWICK AVENUE, RIGHT INTO ALICE STREET, RIGHT INTO MARKET ROAD, LEFT INTO MOORE ROAD, INTO M4 (ALBERT LUTHULI FREEWAY) ALONG THE M4, INTO THE M2 AND PROCEED AS DESCRIBED IN 1, TO THE MTWALUME TAXI RANK.



LGKZNG17-2019-JUL

REGION: ALL

12.6 22064C2100HE00049100 - MTWALUME TO PORT SHEPSTONE

FROM MTWALUME TAXI RANK, ALONG ISIPOFU ROAD TO OLD MAIN ROAD (PORT SHEPSTONE AND HIBBERDENE) LEFT INTO HIBBERDENE SPAR TAXI RANK (DROP AND PICK UP) LEFT INTO PORT SHEPSTONE OLD MAIN ROAD, TURN RIGHT INTO BAISLY STREET, RIGHT INTO CONNOR STREET, LEFT INTO REYNOLD STREET, LEFT INTO NELSON MANDELA AVENUE, RIGHT INTO PORT SHEPSTONE TAXI RANK.

ALONG MAIN ROAD, RIGHT INTO ANGLICAN CHURCH ROAD, LEET INTO NELSON MANDELA AVENUE, RIGHT INTO PORT SHEPSTONE TAXI RANK

OR ALONG MARBURGH ROAD INTO INDUSTRIAL AREA, DROP AND PICK AND RETURN INTO PORT SHEPSTONE TAXI RANK ALONG THE SAME ROUTE.

ALONG NELSON MANDELA AVENUE RIGHT INTO REYNOLD STREET, LEFT INTO ACKEN STREET LEFT INTO DURBAN OLD MAIN ROAD TO HIBBERDENE AND INTO ISIPOFU OLD MAIN ROAD TO UMZUMBE MAGESTERIAL DISTRICT COURT AT TURTON INTO MTWALUME TAXI RANK.

LEFT INTO ISIPOFU ROAD TO MABHELENI SHAYA MOYA TAXI RANK, DROP AND PICK UP, AND RETURN TO MTWALUME TAXI RANK.

FROM MTWALUME TAXI RANK ALONG KWAHLONGWA TRIBAL AUTHORITY ROAD, RIGHT INTO PORT SHEPSTONE OLD MAIN ROAD, RIGHT INTO BAISLY STREET, LEFT INTO CONNOR STREET ALONG RIGHT INTO REYNOLD STREET INTO PORT SHEPSTONE TAXI RANK AND RETURN ALONG SAME ROUTE

12.7 22064C22066V10049101 - MTWALUME TO UMZINTO

> FROM MTWALUME TAXI RANK ALONG ISIPOFU OLD MAIN ROAD TO UMZINTO, RIGHT INTO MTWALUME STATION, NO79, LEFT INTO N2 FREEWAY, LEFT INTO IFAFA BEACH, NO R84 (DROP AND PICK UP) AND RETURN TO ME FREEWAY, ALONG ME, LEFT INTO PARK RYNIE AND PROCEED TO UMZINTO ALONG R104 WEST, RIGHT INTO UMZINTO AND PROCEED TO UMZINTO TAXI RANK.
>
> OR

FROM MTWALUME TAXI RANK LEFT INTO AND ALONG UMZINTO OLD MAIN ROAD, LEFT INTO ESPERANZA MAIN ROAD TO UMZINTO, RIGHT INTO UMZINTO MAIN ROAD AND PROCEED RIGHT INTO UMZINTO TAXI RANK.

RIGHT INTO PARK RYNIE OLD MAIN ROAD AND PROCEED TO SCOTTBURGH HOSPITAL, RIGHT TURN INTO SCOTTBURGH TAXI RANK, DROP OFF, AND PROCEED ALONG THE SAME ROUTE TO UMZINTO.

RETURN JOURNEY:

ALONG MAIN ROAD, R104 FROM UMZINTO, LEFT INTO PARK RYNIE ROAD RIGHT INTO Nº FREEWAY, LEFT INTO IFAFA BEACH, R84 DROP AND RETURN INTO Nº FREEWAY, LEFT INTO UMZUMBE RIGHT TURN ALONG MTWALUME WEST SIDE OF MTWALUME R9 LEFT INTO PORT SHESPTONE OLD MAIN ROAD ALONG ISIPOFU ROAD, RIGHT INTO MTWALUME TAXI RANK.

FROM UMZINTO TAXI RANK ALONG MAIN ROAD RIGHT TURN INTO HIBBERDENE OLD MAIN RIGHT INTO MTWALUME TAXI RANK.

MUNICIPAL NOTICES • MUNISIPALE KENNISGEWINGS

MUNICIPAL NOTICE 105 OF 2019



DANNHAUSER MUNICIPALITY NOTICE NO. 25/06/2019

NOTICE ERRATUM

RESOLUTION FOR LEVYING PROPERTY RATES FOR THE FINANCIAL YEAR 01 JULY 2019 TO 30 JUNE 2020.

Ratepayers are hereby informed of the following changes relating to the abovementioned notice which was advertised on Thursday 11 July 2019 and Thursday 18 July 2019.

Notice is hereby given in terms of section 14(1) and (2) of the Local Government: Municipal Property Rates Act, 2004; that the Council resolved by way of council resolution number 12.1 to levy the rates on property reflected in the schedule below with effect from 1 July 2019

Category of property	Cent amount in the	Cent amount in the
	Rand determined	Rand determined for
	for the relevant	the relevant
	property category	property category
	2018/19 FY	2019/20 FY
	Increased by	INCREASED BY 5.3%
	5.3%	3.3 7 3
Agricultural Property used for	0.0035	0.0037
agricultural purporse		
Agricultural Properties Used for other	0.0462	0.0486
business and commercial purposes		
Small Holdings used for	0 .0035	0 .0037
agricultural/residential purposes		
Small holdings used for business /	0.0462	0.0486
commercial/industrial purposes		

0.0462	0.0486
0.0462	0.0486
0.0463	0.0488
NIL	NIL
0.0462	0.0486
NIL	NIL
0.0462	0.0486
NIL	NIL
NIL	NIL
0.0035	0.0037
0.0132	0.0139
0.0523	0.0551
0.0523	0.0551
0.01059	0.01115
0.0994	0.01047
NIL	NIL
NIL	NIL
	0.0462 0.0463 NIL 0.0462 NIL 0.0462 NIL NIL 0.0035 0.0132 0.0523 0.0523 0.01059 0.0994 NIL

Full details of the Council resolution and rebates, reductions and exclusions specific to each category of owners of properties or owners of a specific category of properties as determined through criteria in the municipality's rates policy are available for inspection on the municipality's offices, website (www.dannhauser.gov.za) and all public libraries.

NAME: Mr Bonginkosi Wiseman Nkosi

DESIGNATION: MUNICIPAL MANAGER

Dannhauser Local Municipality

Private Bag X 1011

Dannhauser

3080

Tel: 034 621 2666 Fax: 034 621 2342

Email: Municipalmanager@dannhauser.gov.za

8-15

Printed by and obtainable from the Government Printer, Bosman Street, Private Bag X85, Pretoria, 0001. Contact Centre Tel: 012-748 6200. eMail: info.egazette@gpw.gov.za Publications: Tel: (012) 748 6053, 748 6061, 748 6065