

KwaZulu-Natal Province KwaZulu-Natal Provinsie

ISIFUNDAZWE SAKWAZULU-NATALI

# Provincial Gazette • Provinsiale Koerant • Igazethi Yesifundazwe


(Registered at the post office as a newspaper) • (As 'n nuusblad by die poskantoor geregistreer) (Irejistiwee njengephephandaba eposihhovisi)

## PIETERMARITZBURG

Vol. 13

19 SEPTEMBER 2019 19 SEPTEMBER 2019 19 KUMANDULO 2019 No. 2120

PART1 OF 2



IMPORTANT NOTICE OF OFFICE RELOCATION

# GOVERNMENT PRINTING WORKS PUBLICATIONS SECTION

Dear valued customer,

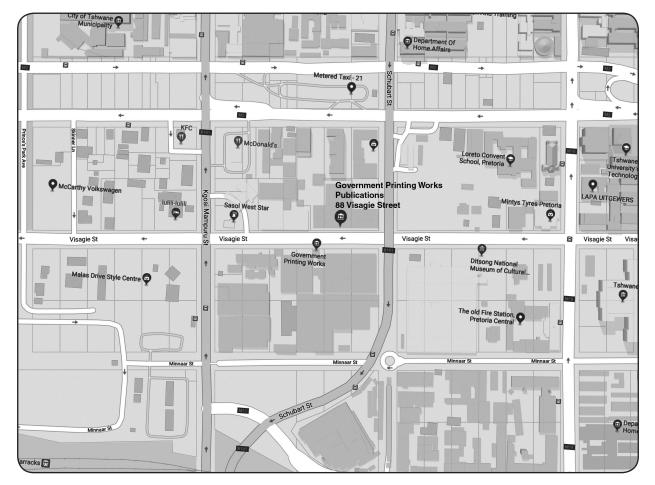
We would like to inform you that with effect from the 1<sup>st</sup> of November 2019, the Publications Section will be relocating to a new facility at the corner of **Sophie de Bruyn** and **Visagie Street**, **Pretoria**. The main telephone and facsimile numbers as well as the e-mail address for the Publications Section will remain unchanged.

Our New Address: 88 Visagie Street Pretoria 0001

Should you encounter any difficulties in contacting us via our landlines during the relocation period, please contact:

Ms Maureen Toka Assistant Director: Publications Cell: 082 859 4910 Tel: 012 748-6066

We look forward to continue serving you at our new address, see map below for our new location.



This gazette is also available free online at www.gpwonline.co.za

## No. 2120 3

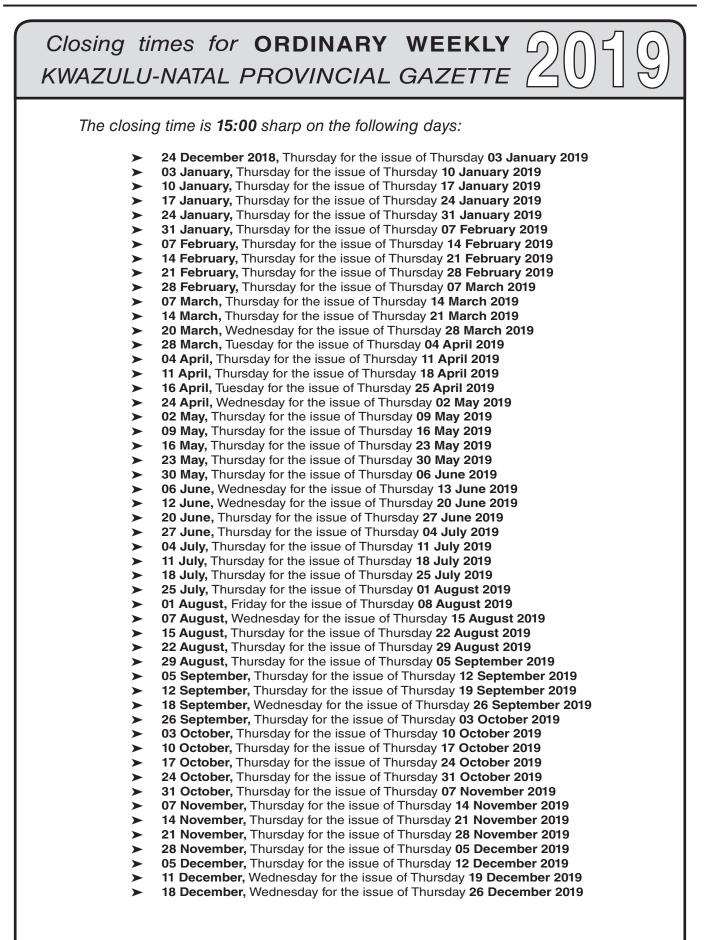
## **IMPORTANT NOTICE:**

THE GOVERNMENT PRINTING WORKS WILL NOT BE HELD RESPONSIBLE FOR ANY ERRORS THAT MIGHT OCCUR DUE TO THE SUBMISSION OF INCOMPLETE / INCORRECT / ILLEGIBLE COPY.

NO FUTURE QUERIES WILL BE HANDLED IN CONNECTION WITH THE ABOVE.

## CONTENTS

		Gazette	Page
		No.	No.
	GENERAL NOTICES • ALGEMENE KENNISGEWINGS		
49	KwaZulu-Natal Gaming and Betting Act, 2010 (Act No. 08 of 2010): Acquisition of Controlling Interest or Financial Interest in Type 'A' Site Operator Licensees	2120	12
49	KwaZulu-Natal Dobbelary en Weddery, 2010 (Wet No. 08 van 2010): Kennisgewing van Aansoek Ontvang om Beherende Belang of Finansiële Belangstelling in 'n Lisensie te verkry	2120	14
	<b>PROVINCIAL NOTICES • PROVINSIALE KENNISGEWINGS</b>		
124	Local Government: Municipal Structures Act, 1998 (Act No. 117 of 1998): By-election in Ward 9 of the Uhlathuze Municipality	2120	17
124	Wet op Plaaslike Regering: Munisipale Strukture, 1998 (Wet No. 117 van 1998): Tussenverkiesing in Wyk 9		
	van die Umhlathuze Munisipaliteit	2120	18
37	Road Carrier Permits: KwaZulu-Natal	2120	19



# **LIST OF TARIFF RATES** FOR PUBLICATION OF NOTICES

## **COMMENCEMENT: 1 APRIL 2018**

## NATIONAL AND PROVINCIAL

Notice sizes for National, Provincial & Tender gazettes 1/4, 2/4, 3/4, 4/4 per page. Notices submitted will be charged at R1008.80 per full page, pro-rated based on the above categories.

Pricing for National, Provincial - Variable Priced Notices					
Notice Type	Page Space	New Price (R)			
Ordinary National, Provincial	1/4 - Quarter Page	252.20			
Ordinary National, Provincial	2/4 - Half Page	504.40			
Ordinary National, Provincial	3/4 - Three Quarter Page	756.60			
Ordinary National, Provincial	4/4 - Full Page	1008.80			

## **EXTRA-ORDINARY**

All Extra-ordinary National and Provincial gazette notices are non-standard notices and attract a variable price based on the number of pages submitted.

The pricing structure for National and Provincial notices which are submitted as **Extra ordinary submissions** will be charged at R3026.32 per page.

The **Government Printing Works** (**GPW**) has established rules for submitting notices in line with its electronic notice processing system, which requires the use of electronic *Adobe* Forms. Please ensure that you adhere to these guidelines when completing and submitting your notice submission.

## **CLOSING TIMES FOR ACCEPTANCE OF NOTICES**

- 1. The *Government Gazette* and *Government Tender Bulletin* are weekly publications that are published on Fridays and the closing time for the acceptance of notices is strictly applied according to the scheduled time for each gazette.
- 2. Please refer to the Submission Notice Deadline schedule in the table below. This schedule is also published online on the Government Printing works website <u>www.gpwonline.co.za</u>

All re-submissions will be subject to the standard cut-off times. All notices received after the closing time will be rejected.

Government Gazette Type	Publication Frequency	Publication Date	Submission Deadline	Cancellations Deadline
National Gazette	Weekly	Friday	Friday 15h00 for next Friday	Tuesday, 15h00 - 3 working days prior to publication
Regulation Gazette	Weekly	Friday	Friday 15h00 for next Friday	Tuesday, 15h00 - 3 working days prior to publication
Petrol Price Gazette	Monthly	Tuesday before 1st Wednesday of the month	One day before publication	1 working day prior to publication
Road Carrier Permits	Weekly	Friday	Thursday 15h00 for next Friday	3 working days prior to publication
Unclaimed Monies (Justice, Labour or Lawyers)	January / September 2 per year	Last Friday	One week before publication	3 working days prior to publication
Parliament (Acts, White Paper, Green Paper)	As required	Any day of the week	None	3 working days prior to publication
Manuals	Bi- Monthly	2nd and last Thursday of the month	One week before publication	3 working days prior to publication
State of Budget (National Treasury)	Monthly	30th or last Friday of the month	One week before publication	3 working days prior to publication
Extraordinary Gazettes	As required	Any day of the week	Before 10h00 on publication date	Before 10h00 on publication date
Legal Gazettes A, B and C	Weekly	Friday	One week before publication	Tuesday, 15h00 - 3 working days prior to publication
Tender Bulletin	Weekly	Friday	Friday 15h00 for next Friday	Tuesday, 15h00 - 3 working days prior to publication
Gauteng	Weekly	Wednesday	Two weeks before publication	3 days <b>after</b> submission deadline
Eastern Cape	Weekly	Monday	One week before publication	3 working days prior to publication
Northern Cape	Weekly	Monday	One week before publication	3 working days prior to publication
North West	Weekly	Tuesday	One week before publication	3 working days prior to publication
KwaZulu-Natal	Weekly	Thursday	One week before publication	3 working days prior to publication
Limpopo	Weekly	Friday	One week before publication	3 working days prior to publication
Mpumalanga	Weekly	Friday	One week before publication	3 working days prior to publication

Government Gazette Type	Publication Frequency	Publication Date	Submission Deadline	Cancellations Deadline
Gauteng Liquor License Gazette	Monthly	Wednesday before the First Friday of the month	Two weeks before publication	3 working days <b>after</b> submission deadline
Northern Cape Liquor License Gazette	Monthly	First Friday of the month	Two weeks before publication	3 working days <b>after</b> submission deadline
National Liquor License Gazette	Monthly	First Friday of the month	Two weeks before publication	3 working days <b>after</b> submission deadline
Mpumalanga Liquor License Gazette	Bi-Monthly	Second & Fourth Friday	One week before publication	3 working days prior to publication

## EXTRAORDINARY GAZETTES

3. *Extraordinary Gazettes* can have only one publication date. If multiple publications of an *Extraordinary Gazette* are required, a separate Z95/Z95Prov *Adobe* Forms for each publication date must be submitted.

## **NOTICE SUBMISSION PROCESS**

- 4. Download the latest *Adobe* form, for the relevant notice to be placed, from the **Government Printing Works** website <u>www.gpwonline.co.za</u>.
- 5. The *Adobe* form needs to be completed electronically using *Adobe Acrobat / Acrobat Reader*. Only electronically completed *Adobe* forms will be accepted. No printed, handwritten and/or scanned *Adobe* forms will be accepted.
- 6. The completed electronic *Adobe* form has to be submitted via email to <u>submit.egazette@gpw.gov.za</u>. The form needs to be submitted in its original electronic *Adobe* format to enable the system to extract the completed information from the form for placement in the publication.
- 7. Every notice submitted **must** be accompanied by an official **GPW** quotation. This must be obtained from the *eGazette* Contact Centre.
- 8. Each notice submission should be sent as a single email. The email **must** contain **all documentation relating to a particular notice submission**.
  - 8.1. Each of the following documents must be attached to the email as a separate attachment:
    - 8.1.1. An electronically completed *Adobe* form, specific to the type of notice that is to be placed.
      - 8.1.1.1. For National *Government Gazette* or *Provincial Gazette* notices, the notices must be accompanied by an electronic Z95 or Z95Prov *Adobe* form
      - 8.1.1.2. The notice content (body copy) **MUST** be a separate attachment.
    - 8.1.2. A copy of the official **Government Printing Works** quotation you received for your notice. (*Please see Quotation section below for further details*)
    - 8.1.3. A valid and legible Proof of Payment / Purchase Order: **Government Printing Works** account customer must include a copy of their Purchase Order. **Non-Government Printing Works** account customer needs to submit the proof of payment for the notice
    - 8.1.4. Where separate notice content is applicable (Z95, Z95 Prov and TForm 3, it should **also** be attached as a separate attachment. (*Please see the Copy Section below, for the specifications*).
    - 8.1.5. Any additional notice information if applicable.

- 9. The electronic *Adobe* form will be taken as the primary source for the notice information to be published. Instructions that are on the email body or covering letter that contradicts the notice form content will not be considered. The information submitted on the electronic *Adobe* form will be published as-is.
- 10. To avoid duplicated publication of the same notice and double billing, Please submit your notice ONLY ONCE.
- 11. Notices brought to **GPW** by "walk-in" customers on electronic media can only be submitted in *Adobe* electronic form format. All "walk-in" customers with notices that are not on electronic *Adobe* forms will be routed to the Contact Centre where they will be assisted to complete the forms in the required format.
- 12. Should a customer submit a bulk submission of hard copy notices delivered by a messenger on behalf of any organisation e.g. newspaper publisher, the messenger will be referred back to the sender as the submission does not adhere to the submission rules.

## QUOTATIONS

- 13. Quotations are valid until the next tariff change.
  - 13.1. Take note: GPW's annual tariff increase takes place on 1 April therefore any quotations issued, accepted and submitted for publication up to 31 March will keep the old tariff. For notices to be published from 1 April, a quotation must be obtained from GPW with the new tariffs. Where a tariff increase is implemented during the year, GPW endeavours to provide customers with 30 days' notice of such changes.
- 14. Each quotation has a unique number.
- 15. Form Content notices must be emailed to the eGazette Contact Centre for a quotation.
  - 15.1. The *Adobe* form supplied is uploaded by the Contact Centre Agent and the system automatically calculates the cost of your notice based on the layout/format of the content supplied.
  - 15.2. It is critical that these *Adobe* Forms are completed correctly and adhere to the guidelines as stipulated by **GPW**.

## 16. APPLICABLE ONLY TO GPW ACCOUNT HOLDERS:

- 16.1. GPW Account Customers must provide a valid GPW account number to obtain a quotation.
- 16.2. Accounts for **GPW** account customers **must** be active with sufficient credit to transact with **GPW** to submit notices.
  - 16.2.1. If you are unsure about or need to resolve the status of your account, please contact the GPW Finance Department prior to submitting your notices. (If the account status is not resolved prior to submission of your notice, the notice will be failed during the process).

## 17. APPLICABLE ONLY TO CASH CUSTOMERS:

- 17.1. Cash customers doing **bulk payments** must use a **single email address** in order to use the **same proof of payment** for submitting multiple notices.
- 18. The responsibility lies with you, the customer, to ensure that the payment made for your notice(s) to be published is sufficient to cover the cost of the notice(s).
- 19. Each quotation will be associated with one proof of payment / purchase order / cash receipt.
  - 19.1. This means that the quotation number can only be used once to make a payment.

## COPY (SEPARATE NOTICE CONTENT DOCUMENT)

- 20. Where the copy is part of a separate attachment document for Z95, Z95Prov and TForm03
  - 20.1. Copy of notices must be supplied in a separate document and may not constitute part of any covering letter, purchase order, proof of payment or other attached documents.

The content document should contain only one notice. (You may include the different translations of the same notice in the same document).

20.2. The notice should be set on an A4 page, with margins and fonts set as follows:

Page size = A4 Portrait with page margins: Top = 40mm, LH/RH = 16mm, Bottom = 40mm; Use font size: Arial or Helvetica 10pt with 11pt line spacing;

Page size = A4 Landscape with page margins: Top = 16mm, LH/RH = 40mm, Bottom = 16mm; Use font size: Arial or Helvetica 10pt with 11pt line spacing;

## CANCELLATIONS

- 21. Cancellation of notice submissions are accepted by GPW according to the deadlines stated in the table above in point 2. Non-compliance to these deadlines will result in your request being failed. Please pay special attention to the different deadlines for each gazette. Please note that any notices cancelled after the cancellation deadline will be published and charged at full cost.
- 22. Requests for cancellation must be sent by the original sender of the notice and must accompanied by the relevant notice reference number (N-) in the email body.

## **A**MENDMENTS TO NOTICES

23. With effect from 01 October 2015, **GPW** will not longer accept amendments to notices. The cancellation process will need to be followed according to the deadline and a new notice submitted thereafter for the next available publication date.

## REJECTIONS

- 24. All notices not meeting the submission rules will be rejected to the customer to be corrected and resubmitted. Assistance will be available through the Contact Centre should help be required when completing the forms. (012-748 6200 or email info.egazette@gpw.gov.za). Reasons for rejections include the following:
  - 24.1. Incorrectly completed forms and notices submitted in the wrong format, will be rejected.
  - 24.2. Any notice submissions not on the correct Adobe electronic form, will be rejected.
  - 24.3. Any notice submissions not accompanied by the proof of payment / purchase order will be rejected and the notice will not be processed.
  - 24.4. Any submissions or re-submissions that miss the submission cut-off times will be rejected to the customer. The Notice needs to be re-submitted with a new publication date.

## **A**PPROVAL OF NOTICES

- 25. Any notices other than legal notices are subject to the approval of the Government Printer, who may refuse acceptance or further publication of any notice.
- 26. No amendments will be accepted in respect to separate notice content that was sent with a Z95 or Z95Prov notice submissions. The copy of notice in layout format (previously known as proof-out) is only provided where requested, for Advertiser to see the notice in final Gazette layout. Should they find that the information submitted was incorrect, they should request for a notice cancellation and resubmit the corrected notice, subject to standard submission deadlines. The cancellation is also subject to the stages in the publishing process, i.e. If cancellation is received when production (printing process) has commenced, then the notice cannot be cancelled.

## **GOVERNMENT PRINTER INDEMNIFIED AGAINST LIABILITY**

- 27. The Government Printer will assume no liability in respect of-
  - 27.1. any delay in the publication of a notice or publication of such notice on any date other than that stipulated by the advertiser;
  - 27.2. erroneous classification of a notice, or the placement of such notice in any section or under any heading other than the section or heading stipulated by the advertiser;
  - 27.3. any editing, revision, omission, typographical errors or errors resulting from faint or indistinct copy.

## LIABILITY OF ADVERTISER

28. Advertisers will be held liable for any compensation and costs arising from any action which may be instituted against the Government Printer in consequence of the publication of any notice.

### **CUSTOMER INQUIRIES**

Many of our customers request immediate feedback/confirmation of notice placement in the gazette from our Contact Centre once they have submitted their notice – While **GPW** deems it one of their highest priorities and responsibilities to provide customers with this requested feedback and the best service at all times, we are only able to do so once we have started processing your notice submission.

**GPW** has a 2-working day turnaround time for processing notices received according to the business rules and deadline submissions.

Please keep this in mind when making inquiries about your notice submission at the Contact Centre.

- 29. Requests for information, quotations and inquiries must be sent to the Contact Centre ONLY.
- 30. Requests for Quotations (RFQs) should be received by the Contact Centre at least **2 working days** before the submission deadline for that specific publication.

## **PAYMENT OF COST**

- 31. The Request for Quotation for placement of the notice should be sent to the Gazette Contact Centre as indicated above, prior to submission of notice for advertising.
- 32. Payment should then be made, or Purchase Order prepared based on the received quotation, prior to the submission of the notice for advertising as these documents i.e. proof of payment or Purchase order will be required as part of the notice submission, as indicated earlier.
- 33. Every proof of payment must have a valid **GPW** quotation number as a reference on the proof of payment document.
- 34. Where there is any doubt about the cost of publication of a notice, and in the case of copy, an enquiry, accompanied by the relevant copy, should be addressed to the Gazette Contact Centre, **Government Printing Works**, Private Bag X85, Pretoria, 0001 email: <u>info.egazette@gpw.gov.za</u> before publication.
- 35. Overpayment resulting from miscalculation on the part of the advertiser of the cost of publication of a notice will not be refunded, unless the advertiser furnishes adequate reasons why such miscalculation occurred. In the event of underpayments, the difference will be recovered from the advertiser, and future notice(s) will not be published until such time as the full cost of such publication has been duly paid in cash or electronic funds transfer into the **Government Printing Works** banking account.
- 36. In the event of a notice being cancelled, a refund will be made only if no cost regarding the placing of the notice has been incurred by the **Government Printing Works**.
- 37. The **Government Printing Works** reserves the right to levy an additional charge in cases where notices, the cost of which has been calculated in accordance with the List of Fixed Tariff Rates, are subsequently found to be excessively lengthy or to contain overmuch or complicated tabulation.

## **PROOF OF PUBLICATION**

- 38. Copies of any of the *Government Gazette* or *Provincial Gazette* can be downloaded from the **Government Printing Works** website <u>www.gpwonline.co.za</u> free of charge, should a proof of publication be required.
- 39. Printed copies may be ordered from the Publications department at the ruling price. The **Government Printing Works** will assume no liability for any failure to post or for any delay in despatching of such *Government Gazette*(s)

## **GOVERNMENT PRINTING WORKS CONTACT INFORMATION**

Physical Address:	Postal Address:	GPW Banking Details:
Government Printing Works	Private Bag X85	Bank: ABSA Bosman Street
149 Bosman Street	Pretoria	Account No.: 405 7114 016
Pretoria	0001	Branch Code: 632-005
For Gazette and Notice submiss	ions: Gazette Submissions:	E-mail: submit.egazette@gpw.gov.za
For queries and quotations, con	tact: Gazette Contact Centre:	E-mail: info.egazette@gpw.gov.za
		Tel: 012-748 6200
Contact person for subscribers:	Mrs M. Toka:	E-mail: subscriptions@gpw.gov.za
		Tel: 012-748-6066 / 6060 / 6058
		Fax: 012-323-9574

## GENERAL NOTICES • ALGEMENE KENNISGEWINGS

## **NOTICE 49 OF 2019**



#### KWAZULU-NATAL GAMING AND BETTING BOARD

#### NOTICE OF APPLICATIONS RECEIVED FOR

#### 1. ACQUISITION OF CONTROLLING INTEREST OR FINANCIAL INTEREST IN TYPE "A" SITE OPERATOR LICENSEES

In terms of Section **34** of the KZN Gaming and Betting Act No. 08 of 2010 as amended, read with Regulation **14** of the Regulations published under the KwaZulu-Natal Gaming and Betting Act, 2010 (Act No. 08 of 2010), notice is hereby given of applications in terms of Section **43A** of the Act aforesaid for Consent to Acquire a Controlling or Financial Interest in Type "A" Site Operator licensees received from the applicants mentioned below:

AP	PLICANT	PERCENTAGE INTEREST SOUGHT	LICENSEE	ROUTE OPERATOR
1.	Phakama Deck and Studs Welding and Installation CC: 57 Sodwana Corridor, Pongola	100%	Pongola Drankwinkel CC t/a Endlunkulu Restaurant operating from 57 Sodwana Corridor, Pongola	Grand Gaming KwaZulu- Natal (RF) (Pty) Ltd t/a Kingdomslots
2.	Saki Sports Bar(Pty) Ltd t/a Saki Sports Bar: 157 Victoria Road, Pietermaritzburg	100%	Cossy Green Trading (Pty) Ltd t/a Saki Sports Bar operating from 157 Victoria Road, Pietermaritzburg	Grand Gaming KwaZulu- Natal (RF) (Pty) Ltd t/a Kingdomslots
3.	Dayalan Pillay t/a Hot Rock Café: 23 Krypton Avenue, Chatsworth	100%	The Hot Rock Cafe (Pty) Ltd t/a The Hot Rock Café operating from Shop 25 Linscott Road, Athlone Park Business Centre, Amanzimtoti	Vukani Gaming KZN (Pty) Ltd t/a V Slots

#### 2. APPLICATION RECEIVED FOR APPROVAL OF RELOCATION OF BUSINESS TO OTHER PREMISES IN TERMS OF SECTION 44 (1) OF THE KWAZULU-NATAL GAMING AND BETTING ACT NO. 08 OF 2010, AS AMENDED

In terms of sections 4(1) (b) and 4(3), read with section 4(4) of the Promotion of Administrative Justice Act, 2000 (Act No.3 of 2000) as amended, notice is hereby given of an application received in terms of Sections 44 (1) and 120 (1) of the KwaZulu-Natal Gaming and Betting Act, 2010 (Act No.8 of 2010), as amended, for the relocation of the below mentioned primary betting business, the full particulars of the applicant are set out in the table below:

APPLICANT	TYPE OF LICENCE	CURRENT LOCATION OF PREMISES	PROPOSED LOCATION OF PREMISES
1. Omame Betshops (Pty) Ltd	Bookmaker	1299 Umngeni Road Durban	Shop 02, 66 Joseph Mdluli Street Durban

#### 3. Public inspection of application

The above mentioned applications will, subject to any ruling by the Board to the contrary in accordance with the provisions of section **34** of the KwaZulu-Natal Gaming and Betting Act, 2010 (Act No. 08 of 2010), be open for public inspection at the offices of the Board at the address mentioned below for the period from **19 September 2019** to **03 October 2019**.

The KZN Gaming & Betting Board Redlands Estate 1 George MacFarlane Wembley Pietermaritzburg

### 4. Invitation to lodge representations

Interested persons are hereby invited to lodge any representations in respect of applications by no later than **16:00** on **03 October 2019.** Representations should be in writing and must contain at least the following information:

- (a) The name of the applicant to whom the representations relate
- (b) The ground(s) on which representations are made.
- (c) The name, address and telephone number of the person submitting the representations.
- (d) An indication as to whether or not the person making the representations wishes to make oral representations when the Board hears the application.

Any representations that do not contain all of the information referred to in paragraph 3 above, will be deemed not to have been lodged with the Board and will not be considered by the Board. Representations should be addressed to:

- By Post: The Chief Executive Officer KwaZulu-Natal Gaming and Betting Board Private Bag X9102 PIETERMARITZBURG 3200
- Hand delivered: The Chief Executive Officer The KZN Gaming & Betting Board Redlands Estate 1 George MacFarlane Wembley Pietermaritzburg

#### **KENNISGEWING 49 VAN 2019**



#### KWAZULU-NATAL DOBBELARY EN WEDDERY RAAD

#### 1. KENNSIGEWING VAN AANSOEK ONTVANG OM BEHERENDE BELANG OF FINANSIELE BELANGSTELLING IN 'N LISENSIE TE VERKRY

In terme van Artikel **34** van die KZN Dobbelary en Weddery Wet No. 08 van 2010 soos gewysig, saamgelees met regulasie **14** van die regulasies afgekondig kragtens die KwaZulu-Natal Dobbelary en Weddery, 2010 (Wet No. 08 van 2010) Regulasies, word hierby kennis gegee van die aansoek in terme van Artikel **43A** van die genoemde Wet te Tipe oordra "A" Perseeloperateurs lisensie ontvang van die ondergenoemde aansoeker:

API	PLIKAANT	PERSENTASIE BELANG GEVRAAGDE	LISENSIE	ROUTE OPERATOR
1.	Phakama Deck and Studs Welding and Installation CC: 57 Sodwana Corridor, Pongola	100%	Pongola Drankwinkel CC t/a Endlunkulu Restaurant operating from 57 Sodwana Corridor, Pongola	Grand Gaming KwaZulu- Natal (RF) (Edms) Bpk h/a Kingdomslots
2.	Saki Sports Bar(Edms) Bpk h/a Saki Sports Bar: 157 Victoria Road, Pietermaritzburg	100%	Cossy Green Trading (Edms) Bpk h/a t/a Saki Sports Bar operating from 157 Victoria Road, Pietermaritzburg	Grand Gaming KwaZulu- Natal (RF) (Edms) Bpk h/a Kingdomslots
3.	Dayalan Pillay h/a Hot Rock Café: 23 Krypton Avenue, Chatsworth	100%	The Hot Rock Cafe (Edms) Bpk h/a The Hot Rock Café operating from Shop 25 Linscott Road, Athlone Park Business Centre, Amanzimtoti	Vukani Gaming KZN (Edms) Bpk h/a V Slots

#### 2. KENNISGEWING VAN AANSOEKE ONTVANG VIR VERWYDERING EN VERHOUDING VAN PRIMÊRE WEDDERY BESIGHEID AAN ANDER PREMIES IN TERME VAN ARTIKEL 44 (1) VAN DIE KWAZULU-NATAL DOBBELARY EN WEDDERY WET NO. 08 VAN 2010

Ingevolge van artikel 4(1) (b) en 4(3), saamgelees met artikel 4(4) van die Promotion of Administrative Justice Act, 2000 (Act No.3 of 2000) kennisgewing word hiermee gegee van die aansoek ontvang ingevolge artikels 44 (1) en 120 (1) van die KwaZulu-Natal Dobbelary en Weddery Wet, 2010 (Wet No 8 van 2010), vir die hervestiging van die onderstaande primêre weddery besigheid, die volledige besonderhede van die aansoeker word in die tabel hieronder uiteengesit:

AANSOEKER	DIE SOORT VAN LISENSIE	HUIDIGE ADRES	VOORGESTELDE ADRES
1. Omame Betshops (Pty) Ltd	Bookmaker	1299 Umngeni Road Durban	Shop 02, 66 Joseph Mdluli Street Durban

#### 3. Openbare inspeksie van aansoek

Die aansoek lê, behoudens enige teenstrydige reëling deur die raad in ooreenstemming met die bepalings van artikel **34** van die KwaZulu-Natal Dobbelary en Weddery Wet, 2010 (Wet No. 08 van 2010), vir openbare inspeksie ter insae by die kantoor van die Raad by die ondergemelde adres vir die tydperk van **19 September 2019** tot **03 Oktober 2019**.

KwaZulu-Natal Dobbelary en Weddery Raad Redlands Estate 1 George MacFarlane Wembley Pietermaritzburg

4 . Uitnodiging om vertoë te rig

Belanghebbende persone word hierby uitgenooi om enige vertoë ten opsigte van die aansoeker te rig teen nie later as **16:00** op **03 Oktober 2019.** Vertoë moet skriftelik geskied en moet minstens die volgende inligting bevat:

- (a) Die name van die aansoeker waarop die vertoë betrekking het;
- (b) Die grond(e) waarop die vertoë berus;
- (c) Die naam, adres en telefoonnommer van die persoon wat die vertoë rig en
- (d) 'n Aanduiding of die persoon wat die vertoë rig ook mondelikse vertoë wil rig, aldan nie, wanneer die raad die aansoek aanhoor.

Enige vertoë wat nie al die besonderhede bevat wat in paragraaf 3 vermeld word nie, sal geag word nie by die raad ingedien te wees nie en sal nie deur die raad oorweeg word nie.

Vertoë moet gerig word aan:

Per Pos:Die Hoof- Uitvoerende Beampte<br/>KwaZulu-Natal Dobbelary en Weddery Raad<br/>Private sak 9102<br/>Pietermaritzburg<br/>3200handaftlewerings:Die Hoof- Uitvoerende Beampte<br/>KZN Gaming & Betting Board<br/>Redlands Estate<br/>1 George MacFarlane<br/>Wembley<br/>Pietermaritzburg



#### IBHODI YEZOKUGEMBULA YAKWAZULU-NATALI

#### ISAZISO NGEZICELO EZAMUKELIWE

#### 1. ZELUNGELO LOKULAWULA NOMA LOKUHLOMULA NGOKWEZIMALI KUZINDAWO ENGU "A" ZOHLOBO LWAMALAYISENSI OKUQHUBA AMBHIZINISI OKUGEMBULA

Ngokwesigaba **34** somthetho wezokuGembula waKwaZulu-Natali, (uMthetho No. 08 ka 2010 osuchitshiyelwe, sifundwa nesigaba **14** soMthethonqubo ngaphansi koMthetho wezokuGembula waKwaZulu-Natali, (uMthetho No. 08 ka 2010), ngalokhu lapha kunikezwa isaziso ngezicelo ngaphansi kwesigaba **43A** somthetho obalulwe ngenhla zelungelo lokulawula noma lokuhlomula ngokwezimali endaweni engu "A" wohlobo lwamalayisensi okuqhuba amabhizinisi okugembula. Ngenzansi amagama ezinkampani ezifake izicelo kanye namakheli azo:

UM	FAKISICELO	ISILINGANISO SOMHLOMULO	UMNINI WELAYISENSI	UMNIKAZI WEMISHINI OGUNYAZIWE
1.	Phakama Deck and Studs Welding and Installation CC: 57 Sodwana Corridor, Pongola	100%	Pongola Drankwinkel CC t/a Endlunkulu Restaurant operating from 57 Sodwana Corridor, Pongola	Grand Gaming KwaZulu- Natal (RF) (Pty) Ltd t/a Kingdomslots
2.	Saki Sports Bar(Pty) Ltd t/a Saki Sports Bar: 157 Victoria Road, Pietermaritzburg	100%	Cossy Green Trading (Pty) Ltd t/a Saki Sports Bar operating from 157 Victoria Road, Pietermaritzburg	Grand Gaming KwaZulu- Natal (RF) (Pty) Ltd t/a Kingdomslots
3.	Dayalan Pillay t/a Hot Rock Café: 23 Krypton Avenue, Chatsworth	100%	The Hot Rock Cafe (Pty) Ltd t/a The Hot Rock Café operating from Shop 25 Linscott Road, Athlone Park Business Centre, Amanzimtoti	Vukani Gaming KZN (Pty) Ltd t/a V Slots

#### 2. ISICELO ESAMUKELIWE SOKUSHINTSHWA KWENDAWO YOKUSEBENZELA

Ngokwesigaba 4(1)(b) no 4(3), sifundwa nesigaba 4(4) ngaphansi koMthetho oKhuthaza Ukwaziswa koMphakathi (uMthetho No. 3 ka 2000), nangokwe sigaba 44(1) kanye nesigaba 120(1) ngaphansi koMthetho wezokuGembula waKwaZulu-Natali, (uMthetho No. 08 ka 2010), kunye nesichibiyelo sawo, ngalokhu lapha kunikezwa isaziso ngesicelo sokushintshwa kwendawo yokugembula. Ngenzansi igama lenkampani efake isicelo kanye nekheli layo:

UMFAKISICELO	UHLOBO LWE	INDAWO YOKUSEBENZELA	INDAWO OKUZOTHUTHELW
	LAYISENSI	YAMANJE	KUYONA
1. Omame Betshops (Pty) Ltd	Bookmaker	1299 Umngeni Road Durban	Shop 02, 66 Joseph Mdluli Street Durban

#### 3. Ukuhlolwa kwezicelo ngumphakathi

Lezi zicelo ezibalulwe ngenhla, kuye ngokuhambisana nanoma yisiphi isinqumo seBhodi esiphikisayo ngokwezinhlinzeko zesigaba 34 soMthetho wezokuGembula waKwaZulu-Natali ka2010 (uMthetho No. 08 ka 2010), izicelo zizokwazi ukubonwa ngumphakathi emahhovisi eBhodi kuleli kheli elibhalwe ngezansi esikhathini esisukela kumhla zingu 19 kuMandulo 2019 kuya mhla zingu 03 kuMfumfu 2019.

The KZN Gaming & Betting Board Redlands Estate 1 George MacFarlane Wembley Pietermaritzburg

#### 4. Isimemo sokwenza izethulo

Abantu abanentshisekelo bayamenywa ukuba benze izethulo lungakadluli mhla zinga **03 kuMfumfu 2019** ngaphambi **kwehora lesine ntambama**. Izethulo kufanele zibhalwe futhi zibe nalemininingwane elandelayo:

(a) Igama lomfakisicelo izethulo eziqondene naye;

- (b) Izizathu izethulo ezenziwa ngaphansi kwazo;
- (c) Igama, ikheli kanye nenombolo yocingo yomuntu oletha izethulo; kanye;
- (d) Nokubalula ukuthi umuntu owenza izethulo ufisa ukwenza izethulo ngomlomo uma iBhodi isilalela isicelo.

Noma iziphi izethulo ezingaluqukethe lonke lolu lwazi olubalulwe endimeni 3 ngenhla zizothathwa ngokuthi azikaze zethulwe kwiBhodi futhi iBhodi angeke izicubungule.

#### Izethulo kufanele zithunyelwe ku:

- Ngeposi: The Chief Executive Officer KwaZulu-Natal Gaming and Betting Board Private Bag X9102 PIETERMARITZBURG 3200
- Ngesandla: The Chief Executive Officer The KZN Gaming & Betting Board Redlands Estate 1 George MacFarlane Wembley Pietermaritzburg

## PROVINCIAL NOTICES • PROVINSIALE KENNISGEWINGS

## **PROVINCIAL NOTICE 124 OF 2019**

## DEPARTMENT OF COOPERATIVE GOVERNANCE AND TRADITIONAL AFFAIRS

### NOTICE IN TERMS OF SECTION 25(4) OF THE LOCAL GOVERNMENT: MUNICIPAL STRUCTURES ACT, 1998: BY-ELECTION IN WARD 9 OF THE UMHLATHUZE MUNICIPALITY

I, Sipho Emmanuel Hlomuka, Member of the KwaZulu-Natal Executive Council responsible for Local Government and Traditional Affairs, and after consultation with the Electoral Commission, hereby give notice under powers vested in me by section 25(4) of the Local Government: Municipal Structures Act, 1998 (Act No. 117 of 1998), that I have called a by-election in Ward 9 of the uMhlathuze Municipality as a result of the vacancy that has occurred in the said Ward, and that I have set 23 October 2019 as the date for the said by-election.

Given under my hand at Pietermaritzburg this 12<sup>th</sup> day of August Two thousand and Nineteen.

### MR S.E. HLOMUKA, MPL

Member of the Executive Council of the Province of KwaZulu-Natal responsible for local government

### **PROVINSIALE KENNISGEWING 124 VAN 2019**

### DEPARTEMENT VAN SAMEWERKENDE REGERING EN TRADISIONELE SAKE

# KENNISGEWING INGEVOLGE ARTIKEL 25(4) VAN DIE WET OP PLAASLIKE REGERING: MUNISIPALE STRUKTURE, 1998: TUSSENVERKIESING IN WYK 9 VAN DIE UMHLATHUZE MUNISIPALITEIT

Ek, Sipho Emmanuel Hlomuka, Lid van die Uitvoerende Raad van KwaZulu-Natal verantwoordelik vir Plaaslike Regering en Tradisionele Sake, na oorlegpleging met die Verkiesingskommissie, gee hiermee kragtens die bevoegdheid aan my verleen deur artikel 25(4) van die Wet op Plaaslike Regering: Munisipale Strukture, 1998 (Wet No. 117 van 1998), kennis dat ek 'n tussenverkiesing geroep het in Wyk 9 van die uMhlathuze Munisipaliteit na aanleiding van die vakature wat in die vermelde wyk ontstaan het, en dat ek 23 Oktober 2019 as die datum vir die vermelde tussenverkiesing vasgestel het.

Gegee onder my Hand te Pietermaritzburg op hierdie 12de dag van Augustus, Tweeduisend-en-negentien.

## MNR S.E. HLOMUKA, LUR

Lid van die Uitvoerende Raad van die Provinsie van KwaZulu-Natal verantwoordelik vir Plaaslike Regering

#### UMNYANGO WEZOKUBUSA NGOKUBAMBISANA NEZOMDABU

# ISAZISO NGOKWESIGABA 25(4) SOMTHETHO WEZINHLAKA ZOMASIPALA WOHULUMENI BASEKHAYA, 1998: UKHETHO LOKUCHIBIYELA KUWADI 9 KUMASIPALA WASEMHALTHUZE

Mina, Sipho Emmanuel Hlomuka, iLungu loMkhandlu oPhethe KwaZulu-Natali elibhekele ezoHulumeni baseKhaya nezoMdabu, ngemuva kokubonisana neKhomishana yoKhetho, ngalokhu ngikhipha isaziso ngokwamandla engiwanikezwe yisigaba 25(4) soMthetho weziNhlaka zoMasipala woHulumeni baseKhaya, 1998 (uMthetho No. 117 ka 1998), sokuthi kuzoba nokhetho lokuchibiyela kuWadi 9 kuMasipala waseMhlathuze ngenxa yokuvela kwesikhala kule Wadi, futhi nginquma umhla zi-23 kuMfumfu 2019 njengosuku okuyobanjwa ngalo lolu khetho lokuchibiyela.

Sikhishwe ngaphansi kweSandla sami eMgungundlovu ngalolu suku lomhla zi-12 kuNcwaba, oNyakeni weziNkulungwane eziMbili neShumi nesiShiyagalolunye.

### MNU. S.E. HLOMUKA

iLungu loMkhandlu oPhethe esiFundazweni saKwaZulu-Natali elibhekele ezoHulumeni baseKhaya

		<b>transport</b> Department: Transport Province of KwaZulu-Natal		<b>GAZETTE</b> LGKZNG22-2019-AUG REGION: ALL			
1)	Application Num	nber: APP0104627	2)	Gazette Number: LGKZNG22-2019-AUG			
3)	Applicant: PN KA ID NO. 49071356 Association: NT		4)	Applicant Address: 58 BRIGE ROAD SEA VIEW DURBAN KWA-ZULU NATAL 4000			
5)	Existing Licence ID NO. NOT APP	• Holder: NOT APPLICABLE LICABLE	6)	Existing Licence Holder Address: NOT APPLICABLE			
7)	Type of applicat	ion: ADD AUTHORISATIONS/ROUTES	8)	Operating Licence Number: LGKZN1403001269			
9)	Vehicle Type: MI	NIBUS	10)	1 X 15 (SEATED) + 0 (STANDING)			
11)	Region: GREATE	ER NORTH					
12.1	1 KZPRERC2756213 - NTUZUMA TO KWAMASHU FROM NTINI TAXI STOP PROCEED TO NTUZUMA BUS DEPOT AND RETURN AT THE DEPORT TURN LEFT TO INKASA ROAD, PICK UP PASSENGERS, TURN LEFT TOIMPANGELE ROAD, RIGHT TO BHEJANE ROAD, RIGHT TO MPISI ROAD, RIGHT TO ROAD106341, RIGHT TO ROAD 106291, PICK UP PASSENGERS, RIGHT TO ROAD 1064291, PICK UP PASSENGERS, RIGHT TO ROAD106429 PICK UP PASSENGERS LEFT INTO ROAD 106341, LEFT TO MPIS ROAD, PROCEED ALONG MPISI ROAD, LEFT TO NUZUMA MAIN, LEFT TO DUMISANI MAKHAYE DRIVE (MR577), LEFT TO INANDA ROAD, INTO MALANDELA ROAD AND PROCEED TO KWAMASHU TAXI RANK. AND RETURN ON THE SAME ROUTE.						
12.2	KZPRERC2756164 - NTUZUMA TO UMHLANGA ROCKS FROM NTINI TAXI STOP ALONG INGCEBO DRIVE, PICK UP PASSENGERS, UNTIL ODAKENI STORE PICK UP PASSENGERS, RIGHT TO KHANGELA STREET PICK UP PASSENGERTS, PASS PHIKISWAYO SCHOL, PICK UP PASSENGERS, INTO MNYAMATHI DRIVE, PICK UP PASSENGERS, INTO ROAD106453, PICKING UP PASSENGERS, LEFT TO ROAD110009, PICK UP PASSENGERS, LEFT TO ROAD11004, PICK UP PASSENGERS, INTO ROAD106453, PICKING UP PASSENGERS, LEFT TO ROAD110009, PICK UP PASSENGERS, LEFT TO ROAD11004, PICK UP PASSENGERS, LEFT TO NODWENGU STREET, PICK UP PASSENGERS, INTO NTUZUMA MAIN ROAD, RIGHT TO BEHARIES, PICK UP PASSENGERS, INTO KHANGELA STREET AT PHOLANI STOPRETURN BSCK TO NODWENGU STREET PICK UP PASSENGERS, LEFT TO KHANGELA STREET, RIGHT TO NTUZUMA MAIN ROAD, LEFT TO ROAD 108296 RETURN ALONG ROAD 108296, RIGHT TO NTUZUMA MAIN ROAD, LEFT TO DUMISANI MAKHAYE DRIVE, RIGHT TO M21, INTO NORTH COAST ROAD, RIGHT NTO RIGHT TO BLACKBURN ROAD, LEFT TO UMHLANGA TAXI RANK. AND RETURN ON THE SAME ROUTE.						
12.3	KZPRERC2756115 - NTUZUMA TO PHOENIX INDUSTRIAL PARK FROM NTINI TAXI STOP PROCEED TO NTUZUMA BUS DEPOT AND RETURN AT THE DEPORT TURN RIGHT TO ROADI06487 PICK UP PASSENGERS, LEFT TO ROADI06585 PICK UP PASSENGERS LEFT TO INCEBO DRIVE PICK UP PASSENGERS, RIGHT TO MQHAWE ROAD, PICK UP PASSENGERS, RIGHT TO IMPUNGUSHE ROAD, LEFT TO INKASA ROAD, PICK UP PASSENGERS, LEFT TO IMPANGELE ROAD, LEFT TO MALANDELA ROAD, INTO HUSLETT ROAD, RIGHT TO ABARDARE DRIVE, LEFT TO PHOENIX HIGHWAY, RIGHT TO PHATHERNON STREET, LEFT TO PANDORA STREET AND RETURN TO NTUZUMA ON THE SAME ROUTE.						
12.4	FROM NTINI TAX PICK UP PASSEN PICKING UP PAS STREET, PICK U RETURN BACK T RETURN ALONG DRIVE INTODINK	NGERTS, PASS PHIKISWAYO SCHOL, PICK UP PASSENGERS SSENGERS, LEFT TO ROAD110009, PICK UP PASSENGERS, LI P PASSENGERS, INTO NTUZUMA MAIN ROAD, RIGHT TO BEH TO NODWENGU STREET PICK UP PASSENGERS, LEFT TO KH ROAD 108296, RIGHT TO NTUZUMA MAIN ROAD, RIGHT TO J	, INTO M EFT TO F HARIES , IANGELA ADAUMIS OAD, RIC	PICK UP PASSENGERS INTO KHANGELA STREET AT PHOLANI STOI A STREET, RIGHT TO NTUZUMA MAIN ROAD, LEFT TO ROADI08296 SANE MAKHAYE DRIVE, (MFØ77)PROCEED DUMISANI MAKHAYE SHT TO CROMPTON STREET, RIGHT TO OLD MAIN ROAD, LEFT TO			

	Depa Tran	artment: sport ince of KwaZulu-Natal		GAZETTE LGKZNG22-2019-AUG REGION: ALL
1)	Application Number: A	PP0104633	2)	Gazette Number: LGKZNG22-2019-AUG
3)	Applicant: MM KHANYI ID NO. 5103175282083 Association: NTUZUM/		4)	Applicant Address: 58 DALTON ROAD CONGEAL DURBAN KWA-ZULU NATAL 4000
5)	Existing Licence Holde ID NO. NOT APPLICAB		6)	Existing Licence Holder Address: NOT APPLICABLE
7)	Type of application: AD	D AUTHORISATIONS/ROUTES	8)	Operating Licence Number: LGKZN1403001064
9)	Vehicle Type: MINIBUS		10)	1 X 15 (SEATED) + 0 (STANDING)
11)	Region: GREATER NO	RTH		
12.1	TURN LEFT TOIMPANGE PASSENGERS, RIGHT T MPIS ROAD, PROCEED	PROCEED TO NTUZUMA BUS DEPOT AND RETUR ELE ROAD, RIGHT TO BHEJANE ROAD, RIGHT TO N O ROAD 1064291, PICK UP PASSENGERS, RIGHT	/IPISI ROAL TO ROAD1 FT TO DUM	DEPORT TURN LEFT TO INKASA ROAD, PICK UP PASSENGERS, 0, RIGHT TO ROAD106341, RIGHT TO ROAD 106291, PICK UP 06429 PICK UP PASSENGERS LEFT INTO ROAD 106341, LEFT TO IISANI MAKHAYE DRIVE (MR77), LEFT TO INANDA ROAD, INTO E SAME ROUTE.
12.2	FROM NTINI TAXI STOP PICK UP PASSENGERT PICKING UP PASSENGE STREET, PICK UP PASS STOPRETURN BSCK TO 108296 RETURN ALONG ROAD, RIGHT NTO RIGH	S, PASS PHIKISWAYO SCHOL, PICK UP PASSENGE RS, LEFT TO ROAD110009, PICK UP PASSENGERS ENGERS, INTO NTUZUMA MAIN ROAD, RIGHT TO I NODWENGU STREET PICK UP PASSENGERS, LEI ROAD 108296, RIGHT TO NTUZUMA MAIN ROAD, I	RS, INTO N LEFT TO BEHARIES T TO KHA LEFT TO DU CKS DRIVE	KENI STORE PICK UP PASSENGERS, RIGHT TO KHANGELA STREET INYAMATHI DRIVE, PICK UP PASSENGERS, INTO ROAD/06453, ROAD 11004, PICK UP PASSENGERS, LEFT TO NODWENGU ,PICK UP PASSENGERS INTO KHANGELA STREET AT PHOLANI NGELA STREET, RIGHT TO NTUZUMA MAIN ROAD, LEFT TO ROAD JMISANI MAKHAYE DRIVE, RIGHT TO №1, INTO NORTH COAST E, PROCEED ALONG UMHLANGA ROCKS DRIVE INTO LIGHTHOUSE INK. AND RETURN ON THE SAME ROUTE.
12.3	FROM NTINI TAXI STOP TO ROAD106585 PICK U TO IMPUNGUSHE ROAD	P PASSENGERS LEFT TO INGCEBO DRIVE PICK U D, LEFT TO INKASA ROAD, PICK UP PASSENGERS, DARE DRIVE, LEFT TO PHOENIX HIGHWAY, RIGHT	P PASSEN	DEPORT TURN RIGHT TO ROADI06487 PICK UP PASSENGERS, LEFT GERS, RIGHT TO MQHAWE ROAD, PICK UP PASSENGERS, RIGHT MPANGELE ROAD, LEFT TO MALANDELA ROAD, INTO HUSLETT IERNON STREET, LEFT TO PANDORA STREET AND RETURN TO
12.4	PICK UP PASSENGERTS PICKING UP PASSENGE STREET, PICK UP PASS RETURN BACK TO NOD RETURN ALONG ROAD DRIVE INTODINKELMAN	ALONG INGCEBO DRIVE, PICK UP PASSENGERS, 5, PASS PHIKISWAYO SCHOL, PICK UP PASSENGERS RS, LEFT TO ROAD110009, PICK UP PASSENGERS ENGERS, INTO NTUZUMA MAIN ROAD, RIGHT TO I WENGU STREET PICK UP PASSENGERS, LEFT TO 108296, RIGHT TO NTUZUMA MAIN ROAD, RIGHT T	RS, INTO M , LEFT TO BEHARIES KHANGEL O ADAUMI ROAD, RI	KENI STORE PICK UP PASSENGERS, RIGHT TO KHANGELA STREET INYAMATHI DRIVE, PICK UP PASSENGERS, INTO ROAD/06453, ROAD 11004, PICK UP PASSENGERS, LEFT TO NODWENGU ,PICK UP PASSENGERS INTO KHANGELA STREET AT PHOLANI STOI A STREET, RIGHT TO NTUZUMA MAIN ROAD, LEFT TO ROAD/08296 SANE MAKHAYE DRIVE, (M®77)PROCEED DUMISANI MAKHAYE GHT TO CROMPTON STREET, RIGHT TO OLD MAIN ROAD, LEFT TO OUTE.

	transport         Department:         Transport         Province of KwaZulu-Natal		GAZETTE LGKZNG22-2019-AUG REGION: ALL
Application Num	<b>iber:</b> APP0104635	2)	Gazette Number: LGKZNG22-2019-AUG
ID NO. 49071356	35086	4)	Applicant Address: 58 BRIGE ROAD SEA VIEW DURBAN KWA-ZULU NATAL 4000
		6)	Existing Licence Holder Address: NOT APPLICABLE
Type of applicat	ion: ADD AUTHORISATIONS/ROUTES	8)	Operating Licence Number: LGKZN1403001795
•••		10)	1 X 14 (SEATED) + 0 (STANDING)
TURN LEFT TOIN PASSENGERS,R MPIS ROAD, PRO	/IPANGELE ROAD, RIGHT TO BHEJANE ROAD, RIGHT TO MI IGHT TO ROAD 1064291, PICK UP PASSENGERS, RIGHT T DCEED ALONG MPISI ROAD, LEFT TO NTUZUMA MAIN, LEF	PISI ROAI O ROAD1 T TO DUN	D. RIGHT TO ROAD106341, RIGHT TO ROAD 106291, PICK UP 06429 PICK UP PASSENGERS LEFT INTO ROAD 106341, LEFT TO IISANI MAKHAYE DRIVE (MB77), LEFT TO INANDA ROAD, INTO
FROM NTINI TAX PICK UP PASSEN PICKING UP PAS STREET, PICK U STOPRETURN B 108296 RETURN B ROAD, RIGHT NT	II STOP ALONG INGCEBO DRIVE, PICK UP PASSENGERS,U NGERTS, PASS PHIKISWAYO SCHOL, PICK UP PASSENGER SENGERS, LEFT TO ROADI10009, PICK UP PASSENGERS, P PASSENGERS, INTO NTUZUMA MAIN ROAD, RIGHT TO BI SCK TO NODWENGU STREET PICK UP PASSENGERS, LEF ALONG ROAD 108296, RIGHT TO NTUZUMA MAIN ROAD, LE O RIGHT TO BLACKBURN ROAD, LEFT TO UMHLANGA ROC	RS, INTO I LEFT TO EHARIES T TO KHA EFT TO D CKS DRIV	MNYAMATHI DRIVE, PICK UP PASSENGERS, INTO ROAD06453, ROAD 11004, PICK UP PASSENGERS, LEFT TO NODWENGU PICK UP PASSENGERS INTO KHANGELA STREET AT PHOLANI NGELA STREET, RIGHT TO NTUZUMA MAIN ROAD, LEFT TO ROAD UMISANI MAKHAYE DRIVE, RIGHT TO M21, INTO NORTH COAST E, PROCEED ALONG UMHLANGA ROCKS DRIVE INTO LIGHTHOUSE
FROM NTINI TAX TO ROAD106585 TO IMPUNGUSHI ROAD, RIGHT TO	(I STOP PROCEED TO NTUZUMA BUS DEPOT AND RETURN PICK UP PASSENGERS LEFT TO INGCEBO DRIVE PICK UP E ROAD, LEFT TO INKASA ROAD, PICK UP PASSENGERS, L D ABARDARE DRIVE, LEFT TO PHOENIX HIGHWAY, RIGHT 1	PASSEN	GERS, RIGHT TO MQHAWE ROAD, PICK UP PASSENGERS, RIGHT MPANGELE ROAD, LEFT TO MALANDELA ROAD, INTO HUSLETT
FROM NTINI TAX PICK UP PASSEN PICKING UP PAS STREET, PICK U RETURN BACK T RETURN ALONG DRIVE INTODINK	II STOP ALONG INGCEBO DRIVE, PICK UP PASSENGERS, U WGERTS, PASS PHIKISWAYO SCHOL, PICK UP PASSENGER SENGERS, LEFT TO ROADI 10009, PICK UP PASSENGERS, P PASSENGERS, INTO NTUZUMA MAIN ROAD, RIGHT TO BI O NODWENGU STREET PICK UP PASSENGERS, LEFT TO F ROAD 108296, RIGHT TO NTUZUMA MAIN ROAD, RIGHT TO KELMAN ROAD INTO OTTO VOLEK, RIGHT TO SHEPSTONE	RS, INTO I LEFT TO EHARIES (HANGEL ) ADAUMI ROAD, RI	MNYAMATHI DRIVE, PICK UP PASSENGERS, INTO ROAD/66453, ROAD 11004, PICK UP PASSENGERS, LEFT TO NODWENGU PICK UP PASSENGERS INTO KHANGELA STREET AT PHOLANI STOI A STREET, RIGHT TO NTUZUMA MAIN ROAD, LEFT TO ROAD/08296 SANE MAKHAYE DRIVE, (MF07)PROCEED DUMISANI MAKHAYE GHT TO CROMPTON STREET, RIGHT TO OLD MAIN ROAD, LEFT TO
	Applicant: PN K, ID NO. 49071356 Association: NT Existing Licence ID NO. NOT APP Type of applicat Vehicle Type: MI Region: GREATI KZPRERC275621 FROM NTINI TAX TURN LEFT TOIN PASSENGERS,R MPIS ROAD, PRO MALANDELA RO KZPRERC275610 FROM NTINI TAX PICK UP PASSE1 PICKING UP PASS STREET, PICK U STOPRETURN B 108296 RETURN ROAD, RIGHT NT ROAD, RIGHT NT ROAD, RIGHT TO KZPRERC275610 FROM NTINI TAX TO ROAD106585 TO IMPUNGUSH ROAD, RIGHT TO KZPRERC275600 FROM NTINI TAX TO ROAD106585 TO IMPUNGUSH ROAD, RIGHT TO NTUZUMA ON TI KZPRERC275600 FROM NTINI TAX PICK UP PASSE1 PICKING UP PAS STREET, PICK U RETURN BACK T RETURN ALONG DRIVE INTODINK	Image: Content of the system of the	Transport Province of KwaZulu-Natal         Application Number: APP0104635       2)         Applicati: PN KANYILE       4)         ID NO. 4907135635086       Association: NTUZUMA A&B TAXI OWNERS ASSOCIATION         Existing Licence Holder: NOT APPLICABLE       6)         ID NO. NOT APPLICABLE       6)         Type of application: ADD AUTHORISATIONS/ROUTES       8)         Vehicle Type: MINIBUS       10)         Region: GREATER NORTH       10)         Region: GREATER NORTH       10)         KZPRERC2756213 - NTUZUMA TO KWAMASHU       FROM NTINI TAXI STOP PROCEED TO NTUZUMA BUS DEPOT AND RETURN AT THE ITURN LEFT TOIMPANGELE ROAD, RIGHT TO NTUZUMA MAIN, LEFT TO DUM MALANDELA ROAD AND PROCEED TO KWAMASHU TAXI RANK. AND RETURN ON TH         KZPRERC2756164 - NTUZUMA TO UMHLANGA ROCKS       FROM NTINI TAXI STOP ALONG INGCEBO DRIVE, PICK UP PASSENGERS, UNTIL ODAD PICK UP PASSENGERS, INTO NTUZUMA MAIN, LEFT TO DUM MALANDELA ROAD AND PROCEED TO KWAMASHU TAXI RANK. AND RETURN ON TH         KZPRERC2756164 - NTUZUMA TO UMHLANGA ROCKS       FROM NTINI TAXI STOP ALONG INGCEBO DRIVE, PICK UP PASSENGERS, UEFT TO NOT STREET, PICK UP PASSENGERS, INTO NTUZUMA MAIN ROAD, RIGHT TO BEHARIES STOPRETURN BSCK TO NODWENGU STREET PICK UP PASSENGERS, UEFT TO KHA 108296 RETURN ALONG ROAD 108296, RIGHT TO NTUZUMA MAIN ROAD, RIGHT TO HALONG AROX ROAD 108297. PICK UP PASSENGERS, LEFT TO IMADAR STOPRETURN ALONG ROAD 108290, PICK UP PASSENGERS, LEFT TO IMADAR AROX PICK UP PASSENGERS, LEFT TO KHA 108296 RETURN ALONG ROAD 108290, PICK UP PASSENGERS, LEFT TO KHA 108296 RETURN ALONG ROAD 108290, PICK UP PASS

		transport		GAZETTE
2		Department:		LGKZNG22-2019-AUG
4		Transport Province of KwaZulu-Natal		REGION: ALL
1)	Application Nu	nber: APP0104712	2)	Gazette Number: LGKZNG22-2019-AUG
3)	Applicant: SM E ID NO. 6401045 Association: NO		4)	Applicant Address: PO BOX 2029 NQUTHU KWAZULU-NATAL 3135
5)	Existing Licenc ID NO. NOT APP	e Holder: NOT APPLICABLE PLICABLE	6)	Existing Licence Holder Address: NOT APPLICABLE
7)	Type of applica	tion: ADD AUTHORISATIONS/ROUTES	8)	Operating Licence Number: LGKZN0203000742
9)	Vehicle Type: M		10)	1 X 15 (SEATED) + 0 (STANDING)
11)	Region: UMZIN	YATHI		
12.1	1 2207GY2202BQ10047668 - NQUTU TO NEWCASTLE FROM NQUTHU TAXI RANK INTO AND ALONG INTO AND ALONG 154 TO BLOOD RIVER, INTO R34(P41), INTO R37, LEFT INTO N11 AND PROCEED TO NEWCASTLE, INTO ALLEN STREET AT THE LAST ROBOT TURN LEFT AND RIGHT TO NEWCASTLE TAXI RANK RETURN TO NQUTHU ALONG THE FORWARD ROUTE IN REVERSE.			
12.2	2207GY2207J510047669 - NQUTHU TO EMONDLO FROM NQUTHU TO EMONDLO TAXI RANK ALONG P54,TURN OFF AT MASONDO CROSSING WHICH BECOMES R9 PICKING UP AND DROPPING OFF EN ROUTE AND RETURN ALONG THE FORWARD ROUTE IN REVERSE.			
12.3	2207GY2206KU10047656 - NQUTU TO DURBAN FROM NQUTHU TAXI RANK INTO AND ALONG R68 TO BABANANGO, RIGHT INTO R34, PASSING THROUGH MELMOTH, RIGHT INTO R66 PASSING THROUGH ESHOWE, PROCEED ALONG R66, RIGHT INTO R102 TO NGINGINDLOVU AND PROCEED TO STANGER ALONG R102, PASSING THROUGH STANGER AND TO N2, RIGHT INTO R1020/N2 AND PROCEED DIRECT TO DURBAN INTO R102 INTO UMNGENI ROAD (R102) SETTING DOWN AT DURBAN STATION AND PROCEED ALONG UMNGENI ROAD INTO SOLDIERS WAY, RIGHT INTO LEOPOLD STREET, LEFT INTO MARKET STREET, RIGHT INTO SMITH STREET, RIGHT INTO WARWICK AVENUE, INTO UNIVERSITY AVENUE TAXI RANK AND RETURN ALONG WARWICK AVENUE, RIGHT INTO ALICE STREET, LEFT INTO ALBERT STREET, RIGHT INTO UMNGENI ROAD AND RETURN TO NQUTHU ALONG THE FORWARD ROUTE IN REVERSE.			
12.4	FROM NQUTHU	00047657 - NQUTU TO EMPANGENI TAXI RANK ALONG THE SAME ROUTE AS IN3ABOVE,UP TO I ROAD AND PROCEED DIRECT TO EMPANGENI TAXI RANK /		NI ALONG R66 AT KWALINI TURN LEFT INTO AND ALONG R34,WHICH "URN THE FORWARD ROUTE IN REVERSE.
12.5	2207GY2207BP10047658 - NQUTHU TO DUNDEE			
	FROM NQUTHU TAXI RANK, INTO P36/2 INTO R68, LEFT INTO R33 INTO VICTORIA STREET, RIGHT INTO SMITH STREET INTO DUNDEE TAXI RANK AND RETURN TO NQUTHU ALONG THE FORWARD ROUTE IN REVERSE.			
12.6	2207GY2206YH	10047661 - NQUTHU TO ULUNDI		
	FROM NQUTHU TAXI RANK TO ULUNDI TAXI RANK PROCEED ALONG R68 TO BABANANGO ALONG R68, TURN LEFT TO GRAVEL ROAD P432 DOWN TO A T-JUNCTION FROM VRYHEID TO MELMOTH (R34) RIGHT INTO AND R34, LEFT INTO AND ALONG R66 INTO ULUNDI TAXI RANK AND RETURN WITH SOME PASSENGERS ALONG THE FORWARD ROUTE IN RESERVE.			
12.7	2207GY2202DH	10047662 - NQUTHU TO LADYSMITH		
	KAREL LANDMA	AN STREET, JOINING R68 AND PROCEED ALONG R68, BYPAS	SING GL	EE, PASSING THROUGH DUNDEE ALONG VICTORIA STREET, INTO ENCOE, LEFT INTO ALONG N11-2 TO LADYSMITH. AT THE FIRST IK AND RETURN ALONG THE FORWARDS ROUTE IN REVERSE
12.8	2207GY22068T1	0047663 - NQUTHU TO PIETERMARITZBURG		
	BECOMES R33/ BYPASSING CO OFF-RAMP, RIG	R68 VIA GLENCOE R1YSMITH TURN LEFT AT THE FIRST TRA	FFIC LIC URG. EN	ERING LAD TO PIETERMARITZBURG VIA DUNDEE VIA WHICH HT INTO AND ALONG R4 INTO P325 BECOMING P544,INTO R103 ITERING PIETERMARITZBURG LEFT INTO THE CHURCH STREET AXI RANK OFF CHURCH STREET AND RETURN ALONG THE
12.9	2207GY2207J51	0047671 - NQUTHU TO VRYHEID		
	BECOMES R14 / VRYHEID.AT TH	AND PROCEED TO JUNCTION OF VRYHEID AND MELMOTH F IE FIRST ROBOT, TURN RIGHT AND SHORT LEFT VRYHEID T	ROADS V	BECOMES R9, PROCEED ALONG MONDLO/GOBINSIMBI WHICH /HICH BECOMES R43 AND PROCEED TO UTRECHT STREET IN K AND RETURN ALONG THE FORWARD ROUTE IN REVERSE.
12.10	2207GY2207J510047659 - NQUTU TO NONDWENI FROM NQUTHU TAXI RANK TO NONDWENI TAXI RANK ALONG MAIN ROAD (P36-2 AND RETURN ALONG THE FORWARD ROUTE IN REVERSE.(PICKING UP AND SETTING DOWN PASSENGERS EN ROUTE.			

		<b>transport</b> Department: Transport Province of KwaZulu-Natal		GAZETTE LGKZNG22-2019-AUG REGION: ALL
1)	Application Nun	nber: APP0105153	2)	Gazette Number: LGKZNG22-2019-AUG
3)	Applicant: M DL ID NO. 60041953 Association: NT		4)	Applicant Address: P O BOX 38309 ESHOWE KWA-ZULU NATAL 4340
5)	Existing Licence ID NO. NOT APP	Beneficial Holder: NOT APPLICABLE	6)	Existing Licence Holder Address: NOT APPLICABLE
7)	Type of applicat	ion: ADD AUTHORISATIONS/ROUTES	8)	Operating Licence Number: LGKZN1403002023
9)	Vehicle Type: M	NIBUS	10)	1 X 15 (SEATED) + 0 (STANDING)
11)	Region: GREAT	ER NORTH		
12.1	FROM NTINI TAX TURN LEFT TOIM PASSENGERS,R MPIS ROAD, PRO MALANDELA RO	IPANGELE ROAD, RIGHT TO BHEJANE ROAD, RIGHT TO IGHT TO ROAD 1064291, PICK UP PASSENGERS, RIGHI OCEED ALONG MPISI ROAD, LEFT TO NTUZUMA MAIN, L AD AND PROCEED TO KWAMASHU TAXI RANK. AND RE	MPISI ROAL TO ROAD1 EFT TO DUM	DEPORT TURN LEFT TO INKASA ROAD, PICK UP PASSENGERS, D, RIGHT TO ROAD106341, RIGHT TO ROAD 106291, PICK UP 06429 PICK UP PASSENGERS LEFT INTO ROAD 106341, LEFT TO MISANI MAKHAYE DRIVE (MR577), LEFT TO INANDA ROAD, INTO IE SAME ROUTE.
12.2	FROM NTINI TAX TO ROAD106585 TO IMPUNGUSH ROAD, RIGHT TO	PICK UP PASSENGERS LEFT TO INGCEBO DRIVE PICK E ROAD, LEFT TO INKASA ROAD, PICK UP PASSENGERS	UP PASSEN 5, LEFT TO II	DEPORT TURN RIGHT TO ROAD/06487 PICK UP PASSENGERS, LEFT GERS, RIGHT TO MQHAWE ROAD, PICK UP PASSENGERS, RIGHT MPANGELE ROAD, LEFT TO MALANDELA ROAD, INTO HUSLETT IERNON STREET, LEFT TO PANDORA STREET AND RETURN TO
12.3	FROM NTINI TAX PICK UP PASSEI PICKING UP PAS STREET, PICK U STOPRETURN B 108296 RETURN ROAD,RIGHT NT	NGERTS, PASS PHIKISWAYO SCHOL, PICK UP PASSENG SENGERS, LEFT TO ROAD110009, PICK UP PASSENGER P PASSENGERS, INTO NTUZUMA MAIN ROAD, RIGHT TC SCK TO NODWENGU STREET PICK UP PASSENGERS, LI ALONG ROAD 108296, RIGHT TO NTUZUMA MAIN ROAD	BERS, INTO I RS, LEFT TO D BEHARIES EFT TO KHA , LEFT TO D ROCKS DRIV	KENI STORE PICK UP PASSENGERS, RIGHT TO KHANGELA STREET MYAMATHI DRIVE, PICK UP PASSENGERS, INTO ROAD106453, ROAD 11004, PICK UP PASSENGERS, LEFT TO NODWENGU ,PICK UP PASSENGERS INTO KHANGELA STREET AT PHOLANI NGELA STREET, RIGHT TO NTUZUMA MAIN ROAD, LEFT TO ROAD UMISANI MAKHAYE DRIVE, RIGHT TO M21, INTO NORTH COAST E, PROCEED ALONG UMHLANGA ROCKS DRIVE INTO LIGHTHOUSE ANK. AND RETURN ON THE SAME ROUTE.
12.4	KZPRERC275606	6 - NTUZUMA TO PINETOWN		
	PICK UP PASSEI PICKING UP PAS STREET, PICK U RETURN BACK 1 RETURN ALONG DRIVE INTODINF	NGERTS, PASS PHIKISWAYO SCHOL, PICK UP PASSENG SENGERS, LEFT TO ROADI 10009, PICK UP PASSENGER P PASSENGERS, INTO NTUZUMA MAIN ROAD, RIGHT TC O NODWENGU STREET PICK UP PASSENGERS, LEFT T ROAD 108296, RIGHT TO NTUZUMA MAIN ROAD, RIGHT	BERS, INTO I RS, LEFT TO D BEHARIES O KHANGEL TO ADAUM NE ROAD, RI	KENI STORE PICK UP PASSENGERS, RIGHT TO KHANGELA STREET MNYAMATHI DRIVE, PICK UP PASSENGERS, INTO ROAD106453, ROAD 11004, PICK UP PASSENGERS, LEFT TO NODWENGU ,PICK UP PASSENGERS INTO KHANGELA STREET AT PHOLANI STOI A STREET, RIGHT TO NTUZUMA MAIN ROAD, LEFT TO ROAD108296 SANE MAKHAYE DRIVE, (MI577)PROCEED DUMISANI MAKHAYE GHT TO CROMPTON STREET, RIGHT TO OLD MAIN ROAD, LEFT TO ROUTE.

		<b>transport</b> Department: Transport Province of KwaZulu-Natal		GAZETTE LGKZNG22-2019-AUG REGION: ALL
1)	Application Nun	nber: APP0105154	2)	Gazette Number: LGKZNG22-2019-AUG
3)	Applicant: TP M ID NO. 56071257 Association: NT		4)	Applicant Address: B 2272 IMBALI ROAD NTUZUMA 4060
5)	Existing Licence ID NO. NOT APP	Beneficial Holder: NOT APPLICABLE	6)	Existing Licence Holder Address: NOT APPLICABLE
7)	Type of applicat	ion: ADD AUTHORISATIONS/ROUTES	8)	Operating Licence Number: LGKZN1403000802
9)	Vehicle Type: M	NIBUS	10)	1 X 15 (SEATED) + 0 (STANDING)
11)	Region: GREAT	ER NORTH		
12.2	TURN LEFT TOIN PASSENGERS, R MPIS ROAD, PRR MALANDELA RO KZPRERC275610 FROM NTINI TAX PICK UP PASSEI PICKING UP PAS STREET, PICK U STOPRETURN B 108296 RETURN ROAD, RIGHT NT ROAD, LEFT TO	IPANGELE ROAD, RIGHT TO BHEJANE ROAD, RIGHT TO IGHT TO ROAD 1064291, PICK UP PASSENGERS, RIGHT DCEED ALONG MPISI ROAD, LEFT TO NTUZUMA MAIN, LE AD AND PROCEED TO KWAMASHU TAXI RANK. AND RET 54 - NTUZUMA TO UMHLANGA ROCKS (I STOP ALONG INGCEBO DRIVE, PICK UP PASSENGERS NGERTS, PASS PHIKISWAYO SCHOL, PICK UP PASSENGERS SENGERS, LEFT TO ROAD110009, PICK UP PASSENGERS SENGERS, LEFT TO ROAD110009, PICK UP PASSENGERS, SENGERS, LEFT TO ROAD110009, PICK UP PASSENGERS, SENGERS, LEFT TO ROAD110009, PICK UP PASSENGERS, LE PASSENGERS, INTO NTUZUMA MAIN ROAD, RIGHT TO SCK TO NODWENGU STREET PICK UP PASSENGERS, LE ALONG ROAD 108296, RIGHT TO NTUZUMA MAIN ROAD, O RIGHT TO BLACKBURN ROAD, LEFT TO UMHLANGA R TANAGER WAY, PROCEED AND TURN LEFT TO UMHLAN	MPISI ROA TO ROAD EFT TO DUM URN ON TH URN ON TH ERS, INTO S, LEFT TO BEHARIES EFT TO KHA LEFT TO KHA	AKENI STORE PICK UP PASSENGERS, RIGHT TO KHANGELA STREET MNYAMATHI DRIVE, PICK UP PASSENGERS, INTO ROAD06453, ROAD 11004, PICK UP PASSENGERS, LEFT TO NODWENGU 5, PICK UP PASSENGERS INTO KHANGELA STREET AT PHOLANI INGELA STREET, RIGHT TO NTUZUMA MAIN ROAD, LEFT TO ROAD IUMISANI MAKHAYE DRIVE, RIGHT TO M21, INTO NORTH COAST E, PROCEED ALONG UMHLANGA ROCKS DRIVE INTO LIGHTHOUSE
12.3	FROM NTINI TAX TO ROAD106585 TO IMPUNGUSH ROAD, RIGHT TO	PICK UP PASSENGERS LEFT TO INGCEBO DRIVE PICK U E ROAD, LEFT TO INKASA ROAD, PICK UP PASSENGERS	JP PASSEN	DEPORT TURN RIGHT TO ROAD/06487 PICK UP PASSENGERS, LEFT IGERS, RIGHT TO MQHAWE ROAD, PICK UP PASSENGERS, RIGHT MPANGELE ROAD, LEFT TO MALANDELA ROAD, INTO HUSLETT HERNON STREET, LEFT TO PANDORA STREET AND RETURN TO
12.4	FROM NTINI TAX PICK UP PASSEI PICKING UP PAS STREET, PICK U RETURN BACK T RETURN ALONG DRIVE INTODINF	NGERTS, PASS PHIKISWAYO SCHOL, PICK UP PASSENG SENGERS, LEFT TO ROAD110009, PICK UP PASSENGER P PASSENGERS, INTO NTUZUMA MAIN ROAD, RIGHT TO 'O NODWENGU STREET PICK UP PASSENGERS, LEFT TC ROAD 108296, RIGHT TO NTUZUMA MAIN ROAD, RIGHT	ERS, INTO S, LEFT TO BEHARIES D KHANGEL TO ADAUM IE ROAD, R	AKENI STORE PICK UP PASSENGERS, RIGHT TO KHANGELA STREET MNYAMATHI DRIVE, PICK UP PASSENGERS, INTO ROAD06453, ROAD 11004, PICK UP PASSENGERS, LEFT TO NODWENGU , PICK UP PASSENGERS INTO KHANGELA STREET AT PHOLANI STOI LA STREET, RIGHT TO NTUZUMA MAIN ROAD, LEFT TO ROAD108296 ISANE MAKHAYE DRIVE, (MI677)PROCEED DUMISANI MAKHAYE IGHT TO CROMPTON STREET, RIGHT TO OLD MAIN ROAD, LEFT TO ROUTE.

		<b>transport</b> Department: Transport Province of KwaZulu-Natal		GAZETTE LGKZNG22-2019-AUG REGION: ALL
1)	Application Num	<b>iber:</b> APP0105159	2)	Gazette Number: LGKZNG22-2019-AUG
3)	Applicant: PN K ID NO. 49071356 Association: NT		4)	Applicant Address: 58 BRIGE ROAD SEA VIEW DURBAN KWA-ZULU NATAL 4000
5)	Existing Licence ID NO. NOT APP	• Holder: NOT APPLICABLE LICABLE	6)	Existing Licence Holder Address: NOT APPLICABLE
7)	Type of applicat	ion: ADD AUTHORISATIONS/ROUTES	8)	Operating Licence Number: LGKZN1403001983
9)	Vehicle Type: MI	NIBUS	10)	1 X 15 (SEATED) + 0 (STANDING)
11)	Region: GREAT			
	2.1 KZPRERC2756213 - NTUZUMA TO KWAMASHU FROM NTINI TAXI STOP PROCEED TO NTUZUMA BUS DEPOT AND RETURN AT THE DEPORT TURN LEFT TO INKASA ROAD, PICK UP PASSENGERS, TURN LEFT TOIMPANGELE ROAD, RIGHT TO BHEJANE ROAD, RIGHT TO MPISI ROAD, RIGHT TO ROAD106341, RIGHT TO ROAD 106291, PICK UP PASSENGERS, RIGHT TO ROAD 1064291, PICK UP PASSENGERS, RIGHT TO ROAD106429 PICK UP PASSENGERS LEFT INTO ROAD 106341, LEFT TO MPIS ROAD, PROCEED ALONG MPISI ROAD, LEFT TO NTUZUMA MAIN, LEFT TO DUMISANI MAKHAYE DRIVE (MF677), LEFT TO INANDA ROAD, INTO MALANDELA ROAD AND PROCEED TO KWAMASHU TAXI RANK. AND RETURN ON THE SAME ROUTE.			
12.2	.2 KZPRERC2756164 - NTUZUMA TO UMHLANGA ROCKS FROM NTNI TAXI STOP ALONG INGCEBO DRIVE, PICK UP PASSENGERS, UNTIL ODAKENI STORE PICK UP PASSENGERS, RIGHT TO KHANGELA STF PICK UP PASSENGERTS, PASS PHIKISWAYO SCHOL, PICK UP PASSENGERS, INTO MNYAMATHI DRIVE, PICK UP PASSENGERS, INTO ROAD/06453, PICKING UP PASSENGERS, LEFT TO ROAD/10009, PICK UP PASSENGERS, LEFT TO ROAD 11004, PICK UP PASSENGERS, LEFT TO NODWENGU STREET, PICK UP PASSENGERS, INTO NTUZUMA MAIN ROAD, RIGHT TO BEHARIES, PICK UP PASSENGERS INTO KHANGELA STREET AT PHOLANI STOPRETURN BSCK TO NODWENGU STREET PICK UP PASSENGERS, LEFT TO KHANGELA STREET, RIGHT TO NTUZUMA MAIN ROAD, LEFT TO NODMILA STREET, RIGHT TO NTUZUMA MAIN ROAD, LEFT TO NODMILA STREET, RIGHT TO NTUZUMA MAIN ROAD, LEFT TO DUMISANI MAKHAYE DRIVE, RIGHT TO M21, INTO NORTH COAST ROAD, RIGHT TO TANAGER WAY, PROCEED AND TURU LEFT TO UMHLANGA ROCKS DRIVE, PROCED ALONG UMHLANGA ROCKS DRIVE INTO LIGHTHOL ROAD, LEFT TO TANAGER WAY. PROCEED AND TURU LEFT TO WINTAN RANK AND RETURN ON THE SAME ROUTE.			MNYAMATHI DRIVE, PICK UP PASSENGERS, INTO ROAD 06453, ROAD 11004, PICK UP PASSENGERS, LEFT TO NODWENGU PICK UP PASSENGERS INTO KHANGELA STREET AT PHOLANI NGELA STREET, RIGHT TO NTUZUMA MAIN ROAD, LEFT TO ROAD UMISANI MAKHAYE DRIVE, RIGHT TO M21, INTO NORTH COAST E, PROCEED ALONG UMHLANGA ROCKS DRIVE INTO LIGHTHOUSE
12.3	FROM NTINI TAX TO ROAD106585 TO IMPUNGUSH ROAD, RIGHT TO	PICK UP PASSENGERS LEFT TO INGCEBO DRIVE PICK UP E ROAD, LEFT TO INKASA ROAD, PICK UP PASSENGERS, L	PASSEN	DEPORT TURN RIGHT TO ROADI06487 PICK UP PASSENGERS, LEFT GERS, RIGHT TO MQHAWE ROAD, PICK UP PASSENGERS, RIGHT MPANGELE ROAD, LEFT TO MALANDELA ROAD, INTO HUSLETT HERNON STREET, LEFT TO PANDORA STREET AND RETURN TO
12.4	KZPRERC275606	6 - NTUZUMA TO PINETOWN		
	PICK UP PASSEN PICKING UP PAS STREET, PICK U RETURN BACK T RETURN ALONG DRIVE INTODINK	NGERTS, PASS PHIKISWAYO SCHOL, PICK UP PASSENGEF SENGERS, LEFT TO ROAD110009, PICK UP PASSENGERS, P PASSENGERS, INTO NTUZUMA MAIN ROAD, RIGHT TO B O NODWENGU STREET PICK UP PASSENGERS, LEFT TO P ROAD 108296, RIGHT TO NTUZUMA MAIN ROAD, RIGHT TO	RS, INTO I LEFT TO EHARIES (HANGEL ) ADAUMI ROAD, RI	KENI STORE PICK UP PASSENGERS, RIGHT TO KHANGELA STREET MNYAMATHI DRIVE, PICK UP PASSENGERS, INTO ROAD/06453, ROAD 11004, PICK UP PASSENGERS, LEFT TO NODWENGU PICK UP PASSENGERS INTO KHANGELA STREET AT PHOLANI STOI A STREET, RIGHT TO NTUZUMA MAIN ROAD, LEFT TO ROAD/08296 ISANE MAKHAYE DRIVE, (MF677)PROCEED DUMISANI MAKHAYE GHT TO CROMPTON STREET, RIGHT TO OLD MAIN ROAD, LEFT TO ROUTE.

	<b>transport</b> Department:         Transport         Province of KwaZulu-Natal		GAZETTE LGKZNG22-2019-AUG REGION: ALL
1)	Application Number: APP0105161	2)	Gazette Number: LGKZNG22-2019-AUG
3)	Applicant: MA NZIMANDE ID NO. 5701295279085 Association: NTUZUMA A&B TAXI OWNERS ASSOCIATION	4)	Applicant Address: 200 BLENNY ROAD NEWLANDS EAST DURBAN KWA ZULU NATAL 4340
5)	Existing Licence Holder: NOT APPLICABLE ID NO. NOT APPLICABLE	6)	Existing Licence Holder Address: NOT APPLICABLE
7)	Type of application: ADD AUTHORISATIONS/ROUTES	8)	Operating Licence Number: LGKZN1403001980
9)	Vehicle Type: MINIBUS	10)	1 X 15 (SEATED) + 0 (STANDING)
11)	Region: GREATER NORTH		
	FROM NTINI TAXI STOP PROCEED TO NTUZUMA BUS DEPOT AND RE TURN LEFT TOIMPANGELE ROAD, RIGHT TO BHEJANE ROAD, RIGHT PASSENGERS, RIGHT TO ROAD 1064291, PICK UP PASSENGERS, RI MPIS ROAD, PROCEED ALONG MPISI ROAD, LEFT TO NTUZUMA MAI MALANDELA ROAD AND PROCEED TO KWAMASHU TAXI RANK. AND	TO MPISI ROAL GHT TO ROAD1 N, LEFT TO DUM	D, RIGHT TO ROAD106341, RIGHT TO ROAD 106291, PICK UP 06429 PICK UP PASSENGERS LEFT INTO ROAD 106341, LEFT TO IISANI MAKHAYE DRIVE (MR577), LEFT TO INANDA ROAD, INTO
12.2	K2PRERC2756164 - NTUZUMA TO UMHLANGA ROCKS FROM NTINI TAXI STOP ALONG INGCEBO DRIVE, PICK UP PASSENGI PICK UP PASSENGERTS, PASS PHIKISWAYO SCHOL, PICK UP PASSEN PICKING UP PASSENGERS, LEFT TO ROAD110009, PICK UP PASSENG STREET, PICK UP PASSENGERS, INTO NTUZUMA MAIN ROAD, RIGHT STOPRETURN BSCK TO NODWENGU STREET PICK UP PASSENGERS 108296 RETURN ALONG ROAD 108296, RIGHT TO NTUZUMA MAIN RC ROAD, RIGHT NTO RIGHT TO BLACKBURN ROAD, LEFT TO UMHLANG ROAD, LEFT TO TANAGER WAY, PROCEED AND TURN LEFT TO UMH	ENGERS, INTO M GERS, LEFT TO TO BEHARIES S, LEFT TO KHA DAD, LEFT TO DI A ROCKS DRIVI	INYAMATHI DRIVE, PICK UP PASSENGERS, INTO ROAD 06453, ROAD 11004, PICK UP PASSENGERS, LEFT TO NODWENGU PICK UP PASSENGERS INTO KHANGELA STREET AT PHOLANI NGELA STREET, RIGHT TO NTUZUMA MAIN ROAD, LEFT TO ROAD JMISANI MAKHAYE DRIVE, RIGHT TO №1, INTO NORTH COAST E, PROCEED ALONG UMHLANGA ROCKS DRIVE INTO LIGHTHOUSE
12.3	KZPRERC2756115 - NTUZUMA TO PHOENIX INDUSTRIAL PARK FROM NTINI TAXI STOP PROCEED TO NTUZUMA BUS DEPOT AND RE TO ROAD106585 PICK UP PASSENGERS LEFT TO INGCEBO DRIVE PI TO IMPUNGUSHE ROAD, LEFT TO INKASA ROAD, PICK UP PASSENG ROAD, RIGHT TO ABARDARE DRIVE, LEFT TO PHOENIX HIGHWAY, R NTUZUMA ON THE SAME ROUTE.	CK UP PASSEN ERS, LEFT TO I	GERS, RIGHT TO MOHAWE ROAD, PICK UP PASSENGERS, RIGHT MPANGELE ROAD, LEFT TO MALANDELA ROAD, INTO HUSLETT
12.4	KZPRERC2756066 - NTUZUMA TO PINETOWN FROM NTINI TAXI STOP ALONG INGCEBO DRIVE, PICK UP PASSENGE PICK UP PASSENGERTS, PASS PHIKISWAYO SCHOL, PICK UP PASSEN PICKING UP PASSENGERS, LEFT TO ROAD110009, PICK UP PASSENC STREET, PICK UP PASSENGERS, INTO NTUZUMA MAIN ROAD, RIGHT RETURN BACK TO NODWENGU STREET PICK UP PASSENGERS, LEF RETURN ALONG ROAD 108296, RIGHT TO NTUZUMA MAIN ROAD, RIG DRIVE INTODINKELMAN ROAD INTO OTTO VOLEK, RIGHT TO SHEPS MOODIE STREET, RIGHT TO HILL STREET TAXI RANK AND RETURN (	ENGÈRS, INTO M GERS, LEFT TO TO BEHARIES T TO KHANGEL GHT TO ADAUMI TONE ROAD, RI	INYAMATHI DRIVE, PICK UP PASSENGERS, INTO ROAD 06453, ROAD 11004, PICK UP PASSENGERS, LEFT TO NODWENGU PICK UP PASSENGERS INTO KHANGELA STREET AT PHOLANI STOI A STREET, RIGHT TO NTUZUMA MAIN ROAD, LEFT TO ROAD108296 SANE MAKHAYE DRIVE, (MRJ7)PROCEED DUMISANI MAKHAYE GHT TO CROMPTON STREET, RIGHT TO OLD MAIN ROAD, LEFT TO

		<b>transport</b> Department: Transport Province of KwaZulu-Natal		GAZETTE LGKZNG22-2019-AUG REGION: ALL
1)	Application Num	<b>iber:</b> APP0105163	2)	Gazette Number: LGKZNG22-2019-AUG
3)	Applicant: PN K ID NO. 49071356 Association: NT		4)	Applicant Address: 58 BRIGE ROAD SEA VIEW DURBAN KWA-ZULU NATAL 4000
5)	Existing Licence ID NO. NOT APP	• Holder: NOT APPLICABLE LICABLE	6)	Existing Licence Holder Address: NOT APPLICABLE
7)	Type of applicat	ion: ADD AUTHORISATIONS/ROUTES	8)	Operating Licence Number: LGKZN1403001984
9)	Vehicle Type: MI		10)	1 X 15 (SEATED) + 0 (STANDING)
11)	Region: GREATI			
	2.1 KZPRERC2756213 - NTUZUMA TO KWAMASHU FROM NTINI TAXI STOP PROCEED TO NTUZUMA BUS DEPOT AND RETURN AT THE DEPORT TURN LEFT TO INKASA ROAD, PICK UP PASSENGERS, TURN LEFT TOIMPANGELE ROAD, RIGHT TO BHEJANE ROAD, RIGHT TO MPISI ROAD, RIGHT TO ROAD106341, RIGHT TO ROAD 106291, PICK UP PASSENGERS, RIGHT TO ROAD 1064291, PICK UP PASSENGERS, RIGHT TO ROAD106429 PICK UP PASSENGERS LEFT INTO ROAD 106341, LEFT TO MPIS ROAD, PROCEED ALONG MPISI ROAD, LEFT TO NTUZUMA MAIN, LEFT TO DUMISANI MAKHAYE DRIVE (MF677), LEFT TO INANDA ROAD, INTO MALANDELA ROAD AND PROCEED TO KWAMASHU TAXI RANK. AND RETURN ON THE SAME ROUTE.			
12.2	.2 KZPRERC2756164 - NTUZUMA TO UMHLANGA ROCKS FROM NTNI TAXI STOP ALONG INGCEBO DRIVE, PICK UP PASSENGERS, UNTIL ODAKENI STORE PICK UP PASSENGERS, RIGHT TO KHANGELA STF PICK UP PASSENGERTS, PASS PHIKISWAYO SCHOL, PICK UP PASSENGERS, INTO MNYAMATHI DRIVE, PICK UP PASSENGERS, INTO ROAD/06453, PICKING UP PASSENGERS, LEFT TO ROAD/10009, PICK UP PASSENGERS, LEFT TO ROAD 11004, PICK UP PASSENGERS, LEFT TO NODWENGU STREET, PICK UP PASSENGERS, INTO NTUZUMA MAIN ROAD, RIGHT TO BEHARIES, PICK UP PASSENGERS INTO KHANGELA STREET AT PHOLANI STOPRETURN BSCK TO NODWENGU STREET PICK UP PASSENGERS, LEFT TO KHANGELA STREET, RIGHT TO NTUZUMA MAIN ROAD, LEFT TO ROAD/LEFT TO DUMISANI MAKHAYE DRIVE, RIGHT TO M21, INTO NORTH COAST ROAD, RIGHT TO RIGHT TO BLACKBURN ROAD, LEFT TO UMILANGA ROCKS DRIVE, PROCEED ALONG UMHLANGA ROCKS DRIVE INTO LIGHTHOU ROAD, LEFT TO TANAGER WAY, PROCEED AND TURN LEFT TO UMHLANGA AND RETURN ON THE SAME ROUTE.			MNYAMATHI DRIVE, PICK UP PASSENGERS, INTO ROAD 06453, ROAD 11004, PICK UP PASSENGERS, LEFT TO NODWENGU PICK UP PASSENGERS INTO KHANGELA STREET AT PHOLANI NGELA STREET, RIGHT TO NTUZUMA MAIN ROAD, LEFT TO ROAD UMISANI MAKHAYE DRIVE, RIGHT TO M21, INTO NORTH COAST E, PROCEED ALONG UMHLANGA ROCKS DRIVE INTO LIGHTHOUSE
12.3	FROM NTINI TAX TO ROAD106585 TO IMPUNGUSH ROAD, RIGHT TO	PICK UP PASSENGERS LEFT TO INGCEBO DRIVE PICK UP E ROAD, LEFT TO INKASA ROAD, PICK UP PASSENGERS, L	PASSEN	DEPORT TURN RIGHT TO ROADI06487 PICK UP PASSENGERS, LEFT GERS, RIGHT TO MQHAWE ROAD, PICK UP PASSENGERS, RIGHT MPANGELE ROAD, LEFT TO MALANDELA ROAD, INTO HUSLETT HERNON STREET, LEFT TO PANDORA STREET AND RETURN TO
12.4	KZPRERC275606	6 - NTUZUMA TO PINETOWN		
	PICK UP PASSEN PICKING UP PAS STREET, PICK U RETURN BACK T RETURN ALONG DRIVE INTODINK	NGERTS, PASS PHIKISWAYO SCHOL, PICK UP PASSENGEF SENGERS, LEFT TO ROAD11009, PICK UP PASSENGERS, P PASSENGERS, INTO NTUZUMA MAIN ROAD, RIGHT TO B O NODWENGU STREET PICK UP PASSENGERS, LEFT TO P ROAD 108296, RIGHT TO NTUZUMA MAIN ROAD, RIGHT TO	RS, INTO I LEFT TO EHARIES (HANGEL ) ADAUMI ROAD, RI	KENI STORE PICK UP PASSENGERS, RIGHT TO KHANGELA STREET MNYAMATHI DRIVE, PICK UP PASSENGERS, INTO ROAD/06453, ROAD 11004, PICK UP PASSENGERS, LEFT TO NODWENGU PICK UP PASSENGERS INTO KHANGELA STREET AT PHOLANI STOI A STREET, RIGHT TO NTUZUMA MAIN ROAD, LEFT TO ROAD/08296 ISANE MAKHAYE DRIVE, (MF677)PROCEED DUMISANI MAKHAYE GHT TO CROMPTON STREET, RIGHT TO OLD MAIN ROAD, LEFT TO ROUTE.

		transport		GAZETTE
2		Department: Transport		LGKZNG22-2019-AUG
	ANNOUNCE SUCC	Province of KwaZulu-Natal		REGION: ALL
1)	Application Nur	nber: APP0105327	2)	Gazette Number: LGKZNG22-2019-AUG
3)	Applicant: NS G ID NO. 64062400 Association: NC		4)	Applicant Address: PO BOX 436 NQUTHU KWA ZULU NATAL 3135
5)	Existing Licence ID NO. NOT APP	e Holder: NOT APPLICABLE PLICABLE	6)	Existing Licence Holder Address: NOT APPLICABLE
7)	Type of applicat	tion: ADD AUTHORISATIONS/ROUTES	8)	Operating Licence Number: LGKZN0203000803
9)	Vehicle Type: M	INIBUS	10)	1 X 15 (SEATED) + 0 (STANDING)
11)	Region: UMZIN	γатні		
12.1	FROM NQUTHU	)0047657 - NQUTU TO EMPANGENI TAXI RANK ALONG THE SAME ROUTE AS IN3ABOVE,UP TO I ROAD AND PROCEED DIRECT TO EMPANGENI TAXI RANK		NI ALONG R66 AT KWALINI TURN LEFT INTO AND ALONG R84,WHICH URN THE FORWARD ROUTE IN REVERSE.
12.2	FROM NQUTHU	0047659 - NQUTU TO NONDWENI TAXI RANK TO NONDWENI TAXI RANK ALONG MAIN ROAD OWN PASSENGERS EN ROUTE.	(P36-2 AN	D RETURN ALONG THE FORWARD ROUTE IN REVERSE.(PICKING UF
12.3	2207GY2207J51	0047671 - NQUTHU TO VRYHEID		
	BECOMES R14	AND PROCEED TO JUNCTION OF VRYHEID AND MELMOTH	ROADS W	BECOMES R9, PROCEED ALONG MONDLO/GOBINSIMBI WHICH /HICH BECOMES R43 AND PROCEED TO UTRECHT STREET IN K AND RETURN ALONG THE FORWARD ROUTE IN REVERSE.
12.4	2207GY2206YH1	0047661 - NQUTHU TO ULUNDI		
	T-JUNCTION FR			ANGO ALONG R68, TURN LEFT TO GRAVEL ROAD P432 DOWN TO A ND ALONG R66 INTO ULUNDI TAXI RANK AND RETURN WITH SOME
12.5	2207GY2202DH1	0047662 - NQUTHU TO LADYSMITH		
	KAREL LANDMA	N STREET, JOINING R68 AND PROCEED ALONG R68, BYPA	SSING GL	E, PASSING THROUGH DUNDEE ALONG VICTORIA STREET, INTO ENCOE, LEFT INTO ALONG NI1-2 TO LADYSMITH. AT THE FIRST K AND RETURN ALONG THE FORWARDS ROUTE IN REVERSE
12.6	2207GY22068T1	0047663 - NQUTHU TO PIETERMARITZBURG		
	BECOMES R33/F BYPASSING CO OFF-RAMP, RIG	R68 VIA GLENCOE R1YSMITH TURN LEFT AT THE FIRST TR LENSO INTO N3 AND PROCEED DIRECT TO PIETERMARITZ	AFFIC LIG BURG. EN	ERING LAD TO PIETERMARITZBURG VIA DUNDEE VIA WHICH HT INTO AND ALONG R4 INTO P325 BECOMING P544,INTO R103 ITERING PIETERMARITZBURG LEFT INTO THE CHURCH STREET XXI RANK OFF CHURCH STREET AND RETURN ALONG THE
12.7	FROM NQUTHU THROUGH ESHO STANGER AND STATION AND P STREET,RIGHT LEFT INTO ALBE	TO Nº, RIGHT INTO R1020/Nº AND PROCEED DIRECT TO DU ROCEED ALONG UMNGENI ROAD INTO SOLDIERS WAY, RI INTO WARWICK AVENUE, INTO UNIVERSITY AVENUE TAXI ERT STREET, RIGHT INTO UMNGENI ROAD AND RETURN TO	IDLOVU AI JRBAN INT IGHT INTC RANK ANI	ND PROCEED TO STANGER ALONG RI02,PASSING THROUGH O R102 INTO UMNGENI ROAD (R102) SETTING DOWN AT DURBAN D LEOPOLD STREET, LEFT INTO MARKET STREET,RIGHT INTO SMITH D RETURN ALONG WARWICK AVENUE, RIGHT INTO ALICE STREET,
12.8	FROM NQUTHU LANDMAN, JOIN DAN PIENAAR S KROG STREET I VOSLOORUS TA	ING R68, RIGHT INTO AND LONG N11, BY PASS NEWCASTL TREET (R543) INTO AND ALONG R23 TO STANDERTON,PAS NTO R23 BY PASSING GREYLINGSTAD AND BALFOUR TOV	LE AND PR SSING THE VARDS HE STON TAXI	RANK, OFF LOADING ONLY AND PROCEED DIRECT TO M2 INTO
12.9		0047655 - NQUTU TO JOHANNESBURG CBD AXI RANK INTO R34 TO BLOODRIVER, BYPASSING UTRECH	HT,RIGHT	INTO NI 1 AND PROCEED AS IN ROUTE (JOHANNESBURG)
12.10	FROM NQUTHU NEWCASTLE,IN FORWARD ROU	TO ALLEN STREET AT THE LAST ROBOT TURN LEFT AND F TE IN REVERSE.		R,INTO R34(P41),INTO R37,LEFT INTO N11 AND PROCEED TO NEWCASTLE TAXI RANK RETURN TO NQUTHU ALONG THE
12.11	FROM NQUTHU ROUTE AND RE	TURN ALONG THE FORWARD ROUTE IN REVERSE.	NDO CRO	SSING WHICH BECOMES R9 PICKING UP AND DROPPING OFF EN
12.12	2207GY2207BP1	0047658 - NQUTHU TO DUNDEE		
		TAXI RANK, INTO P36/2 INTO R68, LEFT INTO R33 INTO VIC UTHU ALONG THE FORWARD ROUTE IN REVERSE.	TORIA ST	REET, RIGHT INTO SMITH STREET INTO DUNDEE TAXI RANK AND

		<b>transport</b> Department: Transport Province of KwaZulu-Natal		GAZETTE LGKZNG22-2019-AUG REGION: ALL
1)	Application Nun	nber: APP0105709	2)	Gazette Number: LGKZNG22-2019-AUG
3)	Applicant: H.H M ID NO. 74071404 Association: RIG		4)	Applicant Address: P O BOX 8465 EMPANGENI
5)	Existing Licence ID NO. NOT APF	e Holder: NOT APPLICABLE PLICABLE	6)	3910 Existing Licence Holder Address: NOT APPLICABLE
7)	Type of applicat	tion: ADD AUTHORISATIONS/ROUTES	8)	Operating Licence Number: LGKZN0703000191
9)	Vehicle Type: M	INIBUS	10)	1 X 15 (SEATED) + 0 (STANDING)
11)	Region: UTHUN	GULU		
12.1	FROM RICHARD CENTRAL ARTEI NONGOMA AND CIRCLE BEFORE	RI AL AND PROCEED OVER THE BRIDGE TURN RIGHT TURN LEFT JOINING R6B PROCEED AND PASS GAME	OT TURN LEFT ENTER N2 PRO RESERVE ENT RCLE TURN LEI	T JOINING BULLION BOULEVARD TURN LEFT JOINING NORTH CEED PASS MTUBATUBA AND TAKE OFF RAMP HLABISA AND TER CIRCLE TURN LEFT PROCEED ON R&B TO NONGOMA ENTER FT PROCEED ON R& TO NONGOMA AND ENTER TAXI RANK
12.2				
12.3	FROM RICHARD CENTRAL ARTEL ENTER ERMELC JOUBERT STREL GOSFORTH PLA RAILWAY STREE	RIAL AND PROCEED OVER THE BRIDGE TURN ENTER I ON VOORTREKKER STREET ON THE ROBOT TURN RI ET PROCEED ON N17 PROCEED PASS ERMELO PLAZA ZA, KEEP LEFT AND TAKE № GERMISTON AND PRETO ET TURN LEFT ENTER GERMISTON TAXI RANK PROCE PARK ROAD THEN TURN LEFT JOIN RANK ROAD AND P	N2 PROCEED F IGHT JOINING AND PROCEED RIA PROCEED ED OFFLOAD	ING BULLION BOULEVARD AND TURN LEFT JOINING NORTH PASS PONGOLA PROCEED ON N2 PASS PIET RETIEF TO EMELO, CHURCH STREET ON THE THIRD ROBOT TURN LEFT JOIN DON N17 PASS LEANDRA PLAZA AND PROCEED ON N17 PASS O ON M2 GERMISTON JOIN JACK STREET AND TURN RIGHT ON AND LOAD PASSENGERS ON GERMISTON STATION 3. OUT FROM I JACK STREET THEN BACK ON THE SAME ROUTE TO RICHARDS
12.4	FROM RICHARD GULDENGRACH		ALK LINE AND	BULLION BOULEVARD ON THE ROBOT TURN RIGHT JOINING TURN RIGHT JOINING GELEIRGANG OFFLOAD AND LOAD NK.
12.5	FROM RICHARD RIGHT TO JOIN		BOT TURN RIG	GHT JOINING BULLION BOULEVARD PROCEED TO <b>R4</b> THEN TURN TERCHANGE BUSINESS PARK OFFLOAD AND LOAD PASSENGERS
12.6	FROM RICHARD JOHN ROSS HIG UNIVERSITY OF	HWAY PROCEED TO THE ROBOT BEFORE THE BRIDG	E TURN LEFT	BULLION BOULEVARD PROCEED TO 184 TURN RIGHT TO JOIN JOINING N2 AND PROCEEDS TAKE ESIKHAWINI AND ZULULAND NTER THE TRAFFIC CIRCLE ON THE OLD N2 AND PROCEED TO KWA ) RICHARDSBAY.

		<b>transport</b> Department: Transport Province of KwaZulu-Natal		GAZETTE LGKZNG22-2019-AUG REGION: ALL
1)	Application Nun	nber: APP0105792	2)	Gazette Number: LGKZNG22-2019-AUG
3)	Applicant: MB N ID NO. 71021454 Association: NT		4)	Applicant Address: 716 WESTRIDGE NEWLANDS WEST 4037
5)	Existing Licence ID NO. NOT APP	e Holder: NOT APPLICABLE PLICABLE	6)	Existing Licence Holder Address: NOT APPLICABLE
7)	Type of applicat	ion: ADD AUTHORISATIONS/ROUTES	8)	Operating Licence Number: LGKZN1403000693
9)	Vehicle Type: M	INIBUS	10)	1 X 15 (SEATED) + 0 (STANDING)
11)	Region: GREAT	ER NORTH		
12.2	TURN LEFT TOIN PASSENGERS, R MPIS ROAD, PRR MALANDELA RO KZPRERC275610 FROM NTINI TAX PICK UP PASSEI PICKING UP PAS STREET, PICK U STOPRETURN B 108296 RETURN ROAD, RIGHT NT ROAD, LEFT TO	IPANGELE ROAD, RIGHT TO BHEJANE ROAD, RIGHT TO IIGHT TO ROAD 1064291, PICK UP PASSENGERS, RIGHT DCEED ALONG MPISI ROAD, LEFT TO NTUZUMA MAIN, LI AD AND PROCEED TO KWAMASHU TAXI RANK. AND RET 34 - NTUZUMA TO UMHLANGA ROCKS (I STOP ALONG INGCEBO DRIVE, PICK UP PASSENGERS NGERTS, PASS PHIKISWAYO SCHOL, PICK UP PASSENGERS SENGERS, LEFT TO ROAD110009, PICK UP PASSENGERS SENGERS, LEFT TO ROAD110009, PICK UP PASSENGERS CK TO NODWENGU STREET PICK UP PASSENGERS, LE ALONG ROAD 108296, RIGHT TO NTUZUMA MAIN ROAD, RIGHT TO SCK TO NODWENGU STREET PICK UP PASSENGERS, LE ALONG ROAD 108296, RIGHT TO NTUZUMA MAIN ROAD, O RIGHT TO BLACKBURN ROAD, LEFT TO UMHLANGA R TANAGER WAY, PROCEED AND TURN LEFT TO UMHLAN	MPISI ROA TO ROAD EFT TO DUM URN ON TH URN ON TH URN ON TH ERS, INTO S, LEFT TO BEHARIES EFT TO KHA LEFT TO KHA	AKENI STORE PICK UP PASSENGERS, RIGHT TO KHANGELA STREET MNYAMATHI DRIVE, PICK UP PASSENGERS, INTO ROAD06453, ROAD 11004, PICK UP PASSENGERS, LEFT TO NODWENGU 5, PICK UP PASSENGERS INTO KHANGELA STREET AT PHOLANI INGELA STREET, RIGHT TO NTUZUMA MAIN ROAD, LEFT TO ROAD IUMISANI MAKHAYE DRIVE, RIGHT TO M21, INTO NORTH COAST E, PROCEED ALONG UMHLANGA ROCKS DRIVE INTO LIGHTHOUSE
12.3	FROM NTINI TAX TO ROAD106585 TO IMPUNGUSH ROAD, RIGHT TO	PICK UP PASSENGERS LEFT TO INGCEBO DRIVE PICK ( E ROAD, LEFT TO INKASA ROAD, PICK UP PASSENGERS	UP PASSEN 6, LEFT TO I	DEPORT TURN RIGHT TO ROAD/06487 PICK UP PASSENGERS, LEFT IGERS, RIGHT TO MQHAWE ROAD, PICK UP PASSENGERS, RIGHT MPANGELE ROAD, LEFT TO MALANDELA ROAD, INTO HUSLETT HERNON STREET, LEFT TO PANDORA STREET AND RETURN TO
12.4	FROM NTINI TAX PICK UP PASSEI PICKING UP PAS STREET, PICK U RETURN BACK 1 RETURN ALONG DRIVE INTODINF	NGERTS, PASS PHIKISWAYO SCHOL, PICK UP PASSENG SSENGERS, LEFT TO ROAD110009, PICK UP PASSENGER P PASSENGERS, INTO NTUZUMA MAIN ROAD, RIGHT TO TO NODWENGU STREET PICK UP PASSENGERS, LEFT TC ROAD 108296, RIGHT TO NTUZUMA MAIN ROAD, RIGHT	ERS, INTO S, LEFT TO BEHARIES O KHANGEL TO ADAUM IE ROAD, R	AKENI STORE PICK UP PASSENGERS, RIGHT TO KHANGELA STREET MNYAMATHI DRIVE, PICK UP PASSENGERS, INTO ROAD/06453, ROAD 11004, PICK UP PASSENGERS, LEFT TO NODWENGU , PICK UP PASSENGERS INTO KHANGELA STREET AT PHOLANI STOI LA STREET, RIGHT TO NTUZUMA MAIN ROAD, LEFT TO ROAD/08296 ISANE MAKHAYE DRIVE, (MB77)PROCEED DUMISANI MAKHAYE IGHT TO CROMPTON STREET, RIGHT TO OLD MAIN ROAD, LEFT TO ROUTE.

3) A II 5) E II 7) T 9) V	Applicant: AM N D NO. 65112856		2)	Gazette Number: LGKZNG22-2019-AUG
5) E 10 7) T 9) V	<b>D NO</b> . 65112856	42088		GALONG HAMBON LONLINGLE LONG AGO
7) T 9) V		ANDA TAALOWNERS ASSOCIATION	4)	Applicant Address: 34 KARANTEEN NEWLANDS WEST DURBAN KWA-ZULU NATAL 4001
9) V	Existing Licence D NO. NOT APP	• Holder: NOT APPLICABLE LICABLE	6)	Existing Licence Holder Address: NOT APPLICABLE
	Type of applicat	ion: ADD AUTHORISATIONS/ROUTES	8)	Operating Licence Number: LGKZN1403000219
	Vehicle Type: MI	NIBUS	10)	1 X 15 (SEATED) + 0 (STANDING)
11) R	Region: GREATI	ER NORTH		
	FROM EMTSHEE PASSENGERS, F RIGHT TO MADA RIGHT TO UNNA LEFT TO MACHV UNNAMED ROAL JOSIAH GUMEDI PINETOWN NEX ALTERNATIVE R FROM EMTSHEE PASSENGERS, F RIGHT TO MADA RIGHT TO MADA RIGHT TO MACHV UNNAMED ROAL	RIGHT TO JABU BLOSE, RIGHT TO PAT MARSHALL, A LA NJIYELA ROAD, RIGHT TO WHITE CITY, PASS RAI MED ROAD AGAIN, RETURN BACK ON UNNAMED RO VANE MZIMELA ROAD, RIGHT TO SIPHO DUBE ROAD O, LEFT TO UNNAMED ROAD AGAIN, LEFT TO M25, RI 5, INTO HENRY PENNINGTON ROAD, BECOMES RICH T TO CHICKEN LICKEN AND RETURN ON THE SAME I OUTE TO PINETOWN SENI TAXI RANK LEFT TO M25, PICK UP PASSENGERS RIGHT TO JABU BLOSE, RIGHT TO PAT MARSHALL, A LA NJIYELA ROAD, RIGHT TO WITE CITY, PASS RAI MED ROAD AGAIN, RETURN BACK ON UNNAMED RC VANE MZIMELA ROAD, RIGHT TO SIPHO DUBE ROAD 0, LEFT TO UNNAMED ROAD AGAIN, LEFT TO M25, PI , RIGHT TO JASIAH GUMEDE, RIGHT TO ALEXANDRA	ND RETURN BA MA TUCK SHOP AD IN WHTE C , LEFT TO MBU GHT TO M5, LEf HMOND ROAD, L ROUTE. S, LEFT TO ANA ND RETURN BA MA TUCK SHOP AD IN WHTE C , LEFT TO MBU CK UP PASSEN C ROAD, SET DC	TORIA, PICK UP PASSENGERS, RIGHT TO XOLANI MNGADI, PICK UP CK ON PAT MARSHALL, LEFT TO MACHWANE MZIMELA ROAD, , LEFT TO MACHWANE MZIMELA ROAD, RIGHT TO UNNAMED ROAD, ITY, LEFT TO UNNAMED ROAD, LEFT TO BEN MGOBHOZI CLOSE, SO SHANGASE ROAD, RIGHT TO GUGU NGUBANE STREET, LEFT TO T TO SHEPSTONE ROAD, RIGHT TO CROMPTON ROAD, RIGHT TO LEFT TO ANDERSON, RIGHT TO KINGS ROAD, INTO RANK NO. 149 IN TORIA, PICK UP PASSENGERS, RIGHT TO XOLANI MNGADI, PICK UP CK ON PAT MARSHALL, LEFT TO MACHWANE MZIMELA ROAD, , LEFT TO UNNAMED ROAD, LEFT TO BEN MGOBHOZI CLOSE, SO SHANGASE ROAD, RIGHT TO GUGU NGUBANE STREET, LEFT TO GERS, RIGHT TO JOIN N2, OFFRAMP TO MIO, OFFRAMP TO ST. WIN PASSENGERS, RIGHT TO TRAFFORD ROAD, INTO HENRY KINGS ROAD, INTO RANK NO. 149 IN PINETOWN NEXT TO CHICKEN

		<b>transport</b> Department: Transport Province of KwaZulu-Natal		<b>GAZETTE</b> LGKZNG22-2019-AUG REGION: ALL
1)	Application Nun	nber: APP0106606	2)	Gazette Number: LGKZNG22-2019-AUG
3)	Applicant: KC KHOZA ID NO. 6312195756088 Association: INANDA TAXI OWNERS ASSOCIATION		4)	Applicant Address: 519 ALEXANDER ROAD BIZLEY PIETERMARITZBURG KWA-ZULU NATAL 3201
5)	Existing Licence Holder: NOT APPLICABLE ID NO. NOT APPLICABLE		6)	Existing Licence Holder Address: NOT APPLICABLE
7)	Type of application: ADD AUTHORISATIONS/ROUTES		8)	Operating Licence Number: LGKZN1403000670
9)	Vehicle Type: MINIBUS		10)	1 X 15 (SEATED) + 0 (STANDING)
11)	Region: GREAT	ER NORTH		
12.1	<ul> <li>KZPRERC2716866 - EMTSHEBHENI/BHAMBAYI TO PINETOWN</li> <li>FROM EMTSHEBENI TAXI RANK LEFT TO M25, PICK UP PASSENGERS, LEFT TO ANATORIA, PICK UP PASSENGERS, RIGHT TO XOLANI MNGADI, PICK UP PASSENGERS, RIGHT TO JABU BLOSE, RIGHT TO PAT MARSHALL, AND RETURN BACK ON PAT MARSHALL, LEFT TO MACHWANE MZIMELA ROAD, RIGHT TO UNNAMED ROAD AGAIN, RETURN BACK ON UNNAMED ROAD IN WHITE CITY, LEFT TO MACHWANE MZIMELA ROAD, RIGHT TO UNNAMED ROAD AGAIN, RETURN BACK ON UNNAMED ROAD IN WHITE CITY, LEFT TO MACHWANE MZIMELA ROAD, RIGHT TO UNNAMED ROAD AGAIN, RETURN BACK ON UNNAMED ROAD IN WHITE CITY, LEFT TO UNNAMED ROAD, LEFT TO BEN MGOBHOZI CLOSE, LEFT TO MACHWANE MZIMELA ROAD, RIGHT TO SIPHO DUBE ROAD, LEFT TO MSUSO SHANGASE ROAD, RIGHT TO GUGU NGUBANE STREET, LEFT TO UNNAMED ROAD, LEFT TO UNNAMED ROAD, AGAIN, LEFT TO M5, RIGHT TO M5, LEFT TO SHEPSTONE ROAD, RIGHT TO CROMPTON ROAD, RIGHT TO JOSIAH GUMEDE, INTO HENRY PENNINGTON ROAD, BECOMES RICHMOND ROAD, LEFT TO ANDERSON, RIGHT TO KINGS ROAD, INTO RANK NO.149 IN PINETOWN NEXT TO CHICKEN LICKEN AND RETURN ON THE SAME ROUTE.</li> <li>ALTERNATIVE ROUTE TO PINETOWN</li> <li>FROM EMTSHEBENI TAXI RANK LEFT TO M25, PICK UP PASSENGERS, LEFT TO ANATORIA, PICK UP PASSENGERS, RIGHT TO XOLANI MNGADI, PICK UP PASSENGERS, RIGHT TO JOBU BLOSE, RIGHT TO PAT MARSHALL, AND RETURN BACK ON PAT MARSHALL, LEFT TO MACHWANE MZIMELA ROAD, RIGHT TO UNNAMED ROAD, RIGHT TO MADALA NJIYELA ROAD, RIGHT TO WHITE CITY, PASS RAMA TUCK SHOP, LEFT TO MACHWANE MZIMELA ROAD, RIGHT TO UNNAMED ROAD, RIGHT TO MANAMED ROAD AGAIN, RETURN BACK ON UNNAMED ROAD IN WHITE CITY, LEFT TO UNNAMED ROAD, RIGHT TO UNNAMED ROAD, RIGHT TO UNNAMED ROAD, RIGHT TO UNNAMED ROAD, RIGHT TO JOHNA ON UNNAMED ROAD IN WHITE CITY, LEFT TO UNNAMED ROAD, RIGHT TO UNNAMED ROAD, RIGHT TO UNNAMED ROAD, RETURN BACK ON UNNAMED ROAD IN WHITE CITY, LEFT TO UNNAMED ROAD, RIGHT TO UNNAMED ROAD, RETOR DAGAIN, RETURN BACK ON UNNAMED ROAD IN WHITE CITY, LEFT TO UNNAMED ROAD, RIGHT TO UNNAMED ROAD, RETOR DO SIPHO DUBE ROAD, LEFT TO MB</li></ul>			
	NOTE: ON RETU	JRN TRIP THE VEHICLE SETS DOWN PASSENGERS	FROM M25 AND	AROUND INANDA AREA.

		<b>transport</b> Department: Transport Province of KwaZulu-Natal		GAZETTE LGKZNG22-2019-AUG REGION: ALL		
1)	Application Nun	nber: APP0106783	2)	Gazette Number: LGKZNG22-2019-AUG		
3)	Applicant: JS MNGOMEZULU ID NO. 5611245568083 Association: MBAZWANA TAXI ASSOCIATION		4)	Applicant Address: PO BOX 207 MBAZWANA KWAZULU- NATAL 3974		
5)	Existing Licence Holder: NOT APPLICABLE ID NO. NOT APPLICABLE		6)	Existing Licence Holder Address: NOT APPLICABLE		
7)	Type of application: ADD AUTHORISATIONS/ROUTES		8)	Operating Licence Number: LGKZN0603000004		
9)	Vehicle Type: MINIBUS		10)	1 X 15 (SEATED) + 0 (STANDING)		
11)	Region: UMKHA	Region: UMKHANYAKUDE				
12.1	KZPRERC2788210 - MBAZWANA TO RICHARDS BAY FROM MBAZWANA TAXI RANK TURN LEFT INTO R47, TURN LEFT INTO R22 PASS HLUHLUWE TURN LEFT INTO N2 PASS MTUBATUBA, THEN TURN LEFT AND JOIN R614 TURN RIGHT INTO CENTRAL ARTERIAL AND RIGHT INTO BULLION BOULEVARD AND THAN TURN RIGHT INTO KRUGER RAND TURN LEFT INTO RICHARDS BAY TAXI RANK DROP OFF AND RETURN WITH PASSENGERS USING THE SAME ROUTES.					
12.2	KZPRERC2788259 - MBAZWANA TO MIDDLEBURG FROM MBAZWANA TAXI RANK TURN LEFT INTO R47 STRAIGHT AND CROSS R22 STRAIGHT JOIN P449 PROCEED PASS JOZINI MALL, THEN TURN LEFT INTO R522/58 PASS JOZINI OLD SHOPPING CENTRE, NKONKONI PROCEED AND RIGHT INTO N2 NORTH STRAIGHT UP TO PHONGOLA PASS TSHELEJUBA HOSPITAL PASS MAHAMBA STRAIGHT UP TO THE END N2 THAN JOIN N17 PASS ERMELO TURN RIGHT INTO N11 PASS HEDRIN UP TO MIDDLEBURG TAXI RANK AND RETURN WITH PASSENGERS USING THE SAME ROUTES.					

		<b>transport</b> Department: Transport Province of KwaZulu-Natal		GAZETTE LGKZNG22-2019-AUG REGION: ALL
1)	Application Num	nber: APP0107863	2)	Gazette Number: LGKZNG22-2019-AUG
3)	Applicant: JT MI ID NO. 58061459 Association: NT		4)	Applicant Address: P.O BOX11355 ASHDOWN 3605
5)		Existing Licence Holder: NOT APPLICABLE ID NO. NOT APPLICABLE		Existing Licence Holder Address: NOT APPLICABLE
7)	Type of applicat	ion: ADD AUTHORISATIONS/ROUTES	8)	Operating Licence Number: LGKZN1403001985
9)	Vehicle Type: MI	NIBUS	10)	1 X 22 (SEATED) + 0 (STANDING)
11)	Region: GREATE	ER NORTH		
	PICK UP PASSENGERTS, PASS PHIKISWAYO SCHOL, PICK UP PASSENGERS, INTO MNYAMATHI DRIVE, PICK UP PASSENGERS, INTO ROAD/06453, PICKING UP PASSENGERS, LEFT TO ROAD/1009, PICK UP PASSENGERS, LEFT TO ROAD/1004, PICK UP PASSENGERS, LEFT TO NODWENGU STREET, PICK UP PASSENGERS, INTO NTUZUMA MAIN ROAD, RIGHT TO BEHARIES, PICK UP PASSENGERS INTO KHANGELA STREET AT PHOLANI STOI RETURN BACK TO NODWENGU STREET PICK UP PASSENGERS, LEFT TO KHANGELA STREET, RIGHT TO NTUZUMA MAIN ROAD, LEFT TO ROAD/08296 RETURN ALONG ROAD 108296, RIGHT TO NTUZUMA MAIN ROAD, RIGHT TO ADAUMISANE MAKHAYE DRIVE, (MB77)PROCEED DUMISANI MAKHAYE DRIVE INTODINKELMAN ROAD INTO OTTO VOLEK, RIGHT TO SHEPSTONE ROAD, RIGHT TO CROMPTON STREET, RIGHT TO OLD MAIN ROAD, LEFT TO MOODIE STREET, RIGHT TO HILL STREET TAXI RANK AND RETURN ON THE SAME ROUTE.			
12.2	KZPRERC2756213 - NTUZUMA TO KWAMASHU FROM NTINI TAXI STOP PROCEED TO NTUZUMA BUS DEPOT AND RETURN AT THE DEPORT TURN LEFT TO INKASA ROAD, PICK UP PASSENGERS, TURN LEFT TOIMPANGELE ROAD, RIGHT TO BHEJANE ROAD, RIGHT TO MPISI ROAD, RIGHT TO ROAD106341, RIGHT TO ROAD 106291, PICK UP PASSENGERS, RIGHT TO ROAD 1064291, PICK UP PASSENGERS, RIGHT TO ROAD106249 PICK UP PASSENGERS LEFT INTO ROAD 106341, LEFT TO MPIS ROAD, PROCEED ALONG MPISI ROAD, LEFT TO NTUZUMA MAIN, LEFT TO DUMISANI MAKHAYE DRIVE (MIXT7), LEFT TO INANDA ROAD, INTO MALANDELA ROAD AND PROCEED TO KWAMASHU TAXI RANK. AND RETURN ON THE SAME ROUTE.			
12.3	KZPRERC2756164 - NTUZUMA TO UMHLANGA ROCKS FROM NTINI TAXI STOP ALONG INGCEBO DRIVE, PICK UP PASSENGERS, UNTIL ODAKENI STORE PICK UP PASSENGERS, RIGHT TO KHANGELA STREET PICK UP PASSENGERS, PASS PHIKISWAYO SCHOL, PICK UP PASSENGERS, INTO MNYAMATHI DRIVE, PICK UP PASSENGERS, INTO ROADI06453, PICKING UP PASSENGERS, LEFT TO ROADI10009, PICK UP PASSENGERS, LEFT TO ROAD 11004, PICK UP PASSENGERS, LEFT TO NODWENGU STREET, PICK UP PASSENGERS, INTO NTUZUMA MAIN ROAD, RIGHT TO BEHARIES, PICK UP PASSENGERS INTO KHANGELA STREET AT PHOLANI STOPRETURN BSCK TO NODWENGU STREET PICK UP PASSENGERS, LEFT TO KHANGELA STREET, RIGHT TO NTUZUMA MAIN ROAD, LEFT TO ROAD 108296 RETURN ALONG ROAD 108296, RIGHT TO NTUZUMA MAIN ROAD, LEFT TO UMHLANGA ROCKS DRIVE, RIGHT TO M21, INTO NORTH COAST ROAD, RIGHT NTO RIGHT TO BLACKBURN ROAD, LEFT TO UMHLANGA ROCKS DRIVE, PROCEED ALONG UMHLANGA ROCKS DRIVE INTO LIGHTHOUSE ROAD, LEFT TO TANAGER WAY, PROCEED AND TURN LEFT TO UMHLANGA TAXI RANK. AND RETURN ON THE SAME ROUTE.			
12.4	KZPRERC2756115 - NTUZUMA TO PHOENIX INDUSTRIAL PARK FROM NTINI TAXI STOP PROCEED TO NTUZUMA BUS DEPOT AND RETURN AT THE DEPORT TURN RIGHT TO ROADI06487 PICK UP PASSENGERS, LEFT TO ROAD106585 PICK UP PASSENGERS LEFT TO INGCEBO DRIVE PICK UP PASSENGERS, RIGHT TO MQHAWE ROAD, PICK UP PASSENGERS, RIGHT TO IMPUNGUSHE ROAD, LEFT TO INKASA ROAD, PICK UP PASSENGERS, LEFT TO IMPANGELE ROAD, LEFT TO MALANDELA ROAD, INTO HUSLETT ROAD, RIGHT TO ABARDARE DRIVE, LEFT TO PHOENIX HIGHWAY, RIGHT TO PHATHERNON STREET, LEFT TO PANDORA STREET AND RETURN TO NTUZUMA ON THE SAME ROUTE.			

	Depa Tran	artment: sport ince of KwaZulu-Natal		GAZETTE LGKZNG22-2019-AUG REGION: ALL
1)	Application Number: A	PP0107865	2)	Gazette Number: LGKZNG22-2019-AUG
3)	Applicant: SL KHUMALO ID NO. 4910165328085 Association: NTUZUMA A&B TAXI OWNERS ASSOCIATION		4)	Applicant Address: A 5401 BOBO ROAD NTUZUMA DURBAN KWA-ZULU NATAL 4359
5)	Existing Licence Holder: NOT APPLICABLE ID NO. NOT APPLICABLE		6)	Existing Licence Holder Address: NOT APPLICABLE
7)	Type of application: AD	D AUTHORISATIONS/ROUTES	8)	Operating Licence Number: LGKZN1403000417
9)	Vehicle Type: MINIBUS		10)	1 X 13 (SEATED) + 0 (STANDING)
11)	Region: GREATER NO	RTH		
12.1	K2PRERC2756164 - NTUZUMA TO UMHLANGA ROCKS FROM NTINI TAXI STOP ALONG INGCEBO DRIVE, PICK UP PASSENGERS, UNTIL ODAKENI STORE PICK UP PASSENGERS, RIGHT TO KHANGELA STREET PICK UP PASSENGERTS, PASS PHIKISWAYO SCHOL, PICK UP PASSENGERS, INTO MNYAMATHI DRIVE, PICK UP PASSENGERS, INTO ROAD106453, PICKING UP PASSENGERS, LEFT TO ROAD11009, PICK UP PASSENGERS, LEFT TO ROAD11004, PICK UP PASSENGERS, LEFT TO NODWENGU STREET, PICK UP PASSENGERS, INTO NTUZUMA MAIN ROAD, RIGHT TO BEHARIES, PICK UP PASSENGERS INTO KHANGELA STREET AT PHOLANI STOPRETURN BSCK TO NODWENGU STREET PICK UP PASSENGERS, LEFT TO KHANGELA STREET, RIGHT TO NTUZUMA MAIN ROAD, LEFT TO ROAD 108296 RETURN ALONG ROAD 108296, RIGHT TO NTUZUMA MAIN ROAD, LEFT TO DUMISANI MAKHAYE DRIVE, RIGHT TO M21, INTO NORTH COAST ROAD, RIGHT NTO RIGHT TO BLACKBURN ROAD, LEFT TO UMHLANGA ROKS DRIVE, PROCEED ALONG UMHLANGA ROCKS DRIVE INTO LIGHTHOUSE ROAD, LEFT TO TANAGER WAY, PROCEED AND TURN LEFT TO UMHLANGA TAXI RANK. AND RETURN ON THE SAME ROUTE.			
12.2	KZPRERC2756066 - NTUZUMA TO PINETOWN FROM NTINI TAXI STOP ALONG INGCEBO DRIVE, PICK UP PASSENGERS, UNTIL ODAKENI STORE PICK UP PASSENGERS, RIGHT TO KHANGELA STREET PICK UP PASSENGERTS, PASS PHIKISWAYO SCHOL, PICK UP PASSENGERS, INTO MNYAMATHI DRIVE, PICK UP PASSENGERS, INTO ROAD06453, PICKING UP PASSENGERS, LEFT TO ROAD11009, PICK UP PASSENGERS, LEFT TO ROAD11004, PICK UP PASSENGERS, LEFT TO NODWENGU STREET, PICK UP PASSENGERS, INTO NTUZUMA MAIN ROAD, RIGHT TO BEHARIES, PICK UP PASSENGERS INTO KHANGELA STREET AT PHOLANI STOI RETURN BACK TO NODWENGU STREET PICK UP PASSENGERS, LEFT TO KHANGELA STREET, RIGHT TO NTUZUMA MAIN ROAD, LEFT TO ROAD108296 RETURN ALONG ROAD 108296, RIGHT TO NTUZUMA MAIN ROAD, RIGHT TO ADAUMISANE MAKHAYE DRIVE, (MR577)PROCEED DUMISANI MAKHAYE DRIVE INTODINKELMAN ROAD INTO OTTO VOLEK, RIGHT TO SHEPSTONE ROAD, RIGHT TO CROMPTON STREET, RIGHT TO OLD MAIN ROAD, LEFT TO MOODIE STREET, RIGHT TO HILL STREET TAXI RANK AND RETURN ON THE SAME ROUTE.			
12.3	KZPRERC2756213 - NTUZUMA TO KWAMASHU FROM NTINI TAXI STOP PROCEED TO NTUZUMA BUS DEPOT AND RETURN AT THE DEPORT TURN LEFT TO INKASA ROAD, PICK UP PASSENGERS, TURN LEFT TOIMPANGELE ROAD, RIGHT TO BHEJANE ROAD, RIGHT TO MPISI ROAD, RIGHT TO ROAD106341, RIGHT TO ROAD 106291, PICK UP PASSENGERS,RIGHT TO ROAD 1064291, PICK UP PASSENGERS, RIGHT TO ROAD106429 PICK UP PASSENGERS LEFT INTO ROAD 106341, LEFT TO MPIS ROAD, PROCEED ALONG MPISI ROAD, LEFT TO NTUZUMA MAIN, LEFT TO DUMISANI MAKHAYE DRIVE (MR577), LEFT TO INANDA ROAD, INTO MALANDELA ROAD AND PROCEED TO KWAMASHU TAXI RANK, AND RETURN ON THE SAME ROUTE.			
12.4	KZPRERC2756115 - NTUZUMA TO PHOENIX INDUSTRIAL PARK FROM NTINI TAXI STOP PROCEED TO NTUZUMA BUS DEPOT AND RETURN AT THE DEPORT TURN RIGHT TO ROAD106487 PICK UP PASSENGERS, LEFT TO ROAD106585 PICK UP PASSENGERS LEFT TO INGCEBO DRIVE PICK UP PASSENGERS, RIGHT TO MQHAWE ROAD, PICK UP PASSENGERS, RIGHT TO IMPUNGUSHE ROAD, LEFT TO INKASA ROAD, PICK UP PASSENGERS, LEFT TO IMPANGELE ROAD, LEFT TO MALANDELA ROAD, INTO HUSLETT ROAD, RIGHT TO ABARDARE DRIVE, LEFT TO PHOENIX HIGHWAY, RIGHT TO PHATHERNON STREET, LEFT TO PANDORA STREET AND RETURN TO NTUZUMA ON THE SAME ROUTE.			

		<b>transport</b> Department: Transport <b>Province of KwaZulu-Natal</b>		GAZETTE LGKZNG22-2019-AUG REGION: ALL
1)	Application Nun	nber: APP0107870	2)	Gazette Number: LGKZNG22-2019-AUG
3)	Applicant: JT MDADANE ID NO. 5806145936089 Association: NTUZUMA A&B TAXI OWNERS ASSOCIATION		4)	Applicant Address: P.O BOX11355 ASHDOWN 3605
5)	Existing Licence Holder: NOT APPLICABLE ID NO. NOT APPLICABLE		6)	Existing Licence Holder Address: NOT APPLICABLE
7)	Type of applicat	ion: ADD AUTHORISATIONS/ROUTES	8)	Operating Licence Number: LGKZN1403001986
9)	Vehicle Type: M	NIBUS	10)	1 X 22 (SEATED) + 0 (STANDING)
11)	Region: GREAT	ER NORTH		
12.1	KZPRERC2756164 - NTUZUMA TO UMHLANGA ROCKS FROM NTINI TAXI STOP ALONG INGCEBO DRIVE, PICK UP PASSENGERS, UNTIL ODAKENI STORE PICK UP PASSENGERS, RIGHT TO KHANGELA STREET PICK UP PASSENGERTS, PASS PHIKISWAYO SCHOL, PICK UP PASSENGERS, INTO MNYAMATHI DRIVE, PICK UP PASSENGERS, INTO ROAD06453, PICKING UP PASSENGERS, LEFT TO ROAD110009, PICK UP PASSENGERS, LEFT TO ROAD 11004, PICK UP PASSENGERS, LEFT TO NODWENGU STREET, PICK UP PASSENGERS, INTO NTUZUMA MAIN ROAD, RIGHT TO BEHARIES, PICK UP PASSENGERS INTO KHANGELA STREET AT PHOLANI STOPRETURN BSCK TO NODWENGU STREET PICK UP PASSENGERS, LEFT TO KHANGELA STREET, RIGHT TO NTUZUMA MAIN ROAD, LEFT TO ROAD 108296 RETURN ALONG ROAD 108296, RIGHT TO NTUZUMA MAIN ROAD, LEFT TO DUMISANI MAKHAYE DRIVE, RIGHT TO M21, INTO NORTH COAST ROAD, RIGHT NTO RIGHT TO BLACKBURR ROAD, LEFT TO UMHLANGA ROCKS DRIVE, PROCEED ALONG UMHLANGA ROCKS DRIVE INTO LIGHTHOUSE ROAD, LEFT TO TANAGER WAY, PROCEED AND TURN LEFT TO UMHLANGA TAXI RANK. AND RETURN ON THE SAME ROUTE.			
12.2	KZPRERC2756066 - NTUZUMA TO PINETOWN FROM NTINI TAXI STOP ALONG INGCEBO DRIVE, PICK UP PASSENGERS, UNTIL ODAKENI STORE PICK UP PASSENGERS, RIGHT TO KHANGELA STREET PICK UP PASSENGERTS, PASS PHIKISWAYO SCHOL, PICK UP PASSENGERS, INTO MNYAMATHI DRIVE, PICK UP PASSENGERS, INTO ROAD/06453, PICKING UP PASSENGERS, LEFT TO ROAD/10009, PICK UP PASSENGERS, LEFT TO ROAD/1004, PICK UP PASSENGERS, LEFT TO NODWENGU STREET, PICK UP PASSENGERS, LEFT TO NODWENGU RETURN BACK TO NODWENGU STREET PICK UP PASSENGERS, LEFT TO KHANGELA STREET, RIGHT TO NTUZUMA MAIN ROAD, RGHT TO ADAUMISANE MAKHAYE DRIVE, (MB77)PROCEED DUMISANI MAKHAYE DRIVE INTODINKELMAN ROAD INTO OTTO VOLEK, RIGHT TO SHEPSTONE ROAD, RIGHT TO CROMPTON STREET, RIGHT TO OLD MAIN ROAD, LEFT TO MOODIE STREET, RIGHT TO HILL STREET TAXI RANK AND RETURN ON THE SAME ROUTE.			
12.3	KZPRERC2756213 - NTUZUMA TO KWAMASHU FROM NTINI TAXI STOP PROCEED TO NTUZUMA BUS DEPOT AND RETURN AT THE DEPORT TURN LEFT TO INKASA ROAD, PICK UP PASSENGERS, TURN LEFT TOIMPANGELE ROAD, RIGHT TO BHEJANE ROAD, RIGHT TO MPISI ROAD, RIGHT TO ROAD106341, RIGHT TO ROAD 106291, PICK UP PASSENGERS, RIGHT TO ROAD 1064291, PICK UP PASSENGERS, RIGHT TO ROAD106429 PICK UP PASSENGERS LEFT INTO ROAD 106341, LEFT TO MPIS ROAD, PROCEED ALONG MPISI ROAD, LEFT TO NTUZUMA MAIN, LEFT TO DUMISANI MAKHAYE DRIVE (MR577), LEFT TO INANDA ROAD, INTO MALANDELA ROAD AND PROCEED TO KWAMASHU TAXI RANK. AND RETURN ON THE SAME ROUTE.			
12.4	KZPRERC27561	15 - NTUZUMA TO PHOENIX INDUSTRIAL PARK		
	FROM NTINI TAXI STOP PROCEED TO NTUZUMA BUS DEPOT AND RETURN AT THE DEPORT TURN RIGHT TO ROAD106487 PICK UP PASSENGERS, LEFT TO ROAD106585 PICK UP PASSENGERS LEFT TO INGCEBO DRIVE PICK UP PASSENGERS, RIGHT TO MQHAWE ROAD, PICK UP PASSENGERS, RIGHT TO IMPUNGUSHE ROAD, LEFT TO INKASA ROAD, PICK UP PASSENGERS, LEFT TO IMPANGELE ROAD, LEFT TO MALANDELA ROAD, INTO HUSLETT ROAD, RIGHT TO ABARDARE DRIVE, LEFT TO PHOENIX HIGHWAY, RIGHT TO PHATHERNON STREET, LEFT TO PANDORA STREET AND RETURN TO NTUZUMA ON THE SAME ROUTE.			

2	transport Department: Transport Province of KwaZulu-Natal		GAZETTE LGKZNG22-2019-AUG REGION: ALL
1)	Application Number: APP0108727	2)	Gazette Number: LGKZNG22-2019-AUG
3)	Applicant: CV THWALA ID NO. 6507285703086 Association: OSIZWENI UTRECHT B.TAXI ASSOCIATION	4)	Applicant Address: PO BOX 7785 NEWCASTLE KWA-ZULU NATAL 2940
5)	Existing Licence Holder: NOT APPLICABLE ID NO. NOT APPLICABLE	6)	Existing Licence Holder Address: NOT APPLICABLE
7)	Type of application: ADD AUTHORISATIONS/ROUTES	8)	Operating Licence Number: LGKZN0103000224
9)	Vehicle Type: MINIBUS	10)	1 X 15 (SEATED) + 0 (STANDING)
11)	Region: AMAJUBA		
12.1	K2NPR32000882OL98665 - OSIZWENI TO NEWCASTLE MALL. FROM OSIZWENI TAXI RANK PICK UP PASSENGERS AT OBI STREET, L PICK UP PASSENGERS, PASS MADADENI INTERSECTION, LEFT TO NI NEWCASTLE MALL AND RETURN ON THE SAME ROUTE.		

		<b>transport</b> Department: Transport Province of KwaZulu-Natal		<b>GAZETTE</b> LGKZNG22-2019-AUG REGION: ALL
1)	Application Nun	nber: APP0109041	2)	Gazette Number: LGKZNG22-2019-AUG
3)	Applicant: BM S ID NO. 83030157 Association: IN/		4)	Applicant Address: 182523 MZINYATHI DRIVE INANDA KWAZULU NATAL 4310
5)	Existing Licence ID NO. NOT APF	e Holder: NOT APPLICABLE LICABLE	6)	Existing Licence Holder Address: NOT APPLICABLE
7)	Type of applicat	ion: ADD AUTHORISATIONS/ROUTES	8)	Operating Licence Number: LGKZN1403001329
9)	Vehicle Type: M	NIBUS	10)	1 X 15 (SEATED) + 0 (STANDING)
11)	Region: GREAT	ER NORTH		
12.1	FROM EMTSHEE PASSENGERS, F RIGHT TO MADA RIGHT TO UNNA LEFT TO MACH UNNAMED ROAT JOSIAH GUMEDI PINETOWN NEX ALTERNATIVE R FROM EMTSHEE PASSENGERS, F RIGHT TO MADA RIGHT TO MADA	RIGHT TO JABU BLOSE, RIGHT TO PAT MARSHALL, A LA NJIYELA ROAD, RIGHT TO WHITE CITY, PASS RA MED ROAD AGAIN, RETURN BACK ON UNNAMED RO VANE MZIMELA ROAD, RIGHT TO SIPHO DUBE ROAD ), LEFT TO UNNAMED ROAD AGAIN, LEFT TO M25, RI E, INTO HENRY PENNINGTON ROAD, BECOMES RICH T O CHICKEN LICKEN AND RETURN ON THE SAME OUTE TO PINETOWN BENI TAXI RANK LEFT TO M25, PICK UP PASSENGER: RIGHT TO JABU BLOSE, RIGHT TO PAT MARSHALL, A LA NJIYELA ROAD, RIGHT TO WHITE CITY, PASS RA MED ROAD AGAIN, RETURN BACK ON UNNAMED RO VANE MZIMELA ROAD, RIGHT TO SIPHO DUBE ROAD	AND RETURN BAN MA TUCK SHOP, DAD IN WHITE CI D, LEFT TO MBUS IGHT TO M5, LEF HMOND ROAD, L ROUTE. S, LEFT TO ANAT AND RETURN BAN MA TUCK SHOP, DAD IN WHITE CI D, LEFT TO MBUS	TORIA, PICK UP PASSENGERS, RIGHT TO XOLANI MNGADI, PICK UP CK ON PAT MARSHALL, LEFT TO MACHWANE MZIMELA ROAD, LEFT TO MACHWANE MZIMELA ROAD, RIGHT TO UNNAMED ROAD, TY, LEFT TO UNNAMED ROAD, LEFT TO BEN MGOBHOZI CLOSE, SO SHANGASE ROAD, RIGHT TO GUGU NGUBANE STREET, LEFT TO T TO SHEPSTONE ROAD, RIGHT TO COMPTON ROAD, RIGHT TO EFT TO ANDERSON, RIGHT TO KINGS ROAD, INTO RANK NO.149 IN TORIA, PICK UP PASSENGERS, RIGHT TO XOLANI MNGADI, PICK UP CK ON PAT MARSHALL, LEFT TO MACHWANE MZIMELA ROAD, LEFT TO UNNAMED ROAD, LEFT TO BEN MGOBHOZI CLOSE, SO SHANGASE ROAD, RIGHT TO GUGU NGUBANE STREET, LEFT TO
	JOHNS AVENUE PENNINGTON R LICKEN AND RE	, RIGHT TO JOSIAH GUMEDE, RIGHT TO ALEXANDRA	A ROAD, SET DO SON, RIGHT TO I	GERS, RIGHT TO JOIN N2, OFFRAMP TO M19, OFFRAMP TO ST. WIN PASSENGERS, RIGHT TO TRAFFORD ROAD, INTO HENRY KINGS ROAD, INTO RANK NO. 149 IN PINETOWN NEXT TO CHICKEN AROUND INANDA AREA.

	transport Department: Transport Province of KwaZulu-Natal		GAZETTE LGKZNG22-2019-AUG REGION: ALL
1)	Application Number: APP0109342	2)	Gazette Number: LGKZNG22-2019-AUG
3)	Applicant: UJ MNTAMBO ID NO. 5707100265086 Association: OSIZWENI UTRECHT B.TAXI ASSOCIATION	4)	Applicant Address: P O BOX 51724 OSIZWENI KWAZULU-NATAL 2952
5)	Existing Licence Holder: NOT APPLICABLE ID NO. NOT APPLICABLE	6)	Existing Licence Holder Address: NOT APPLICABLE
7)	Type of application: ADD AUTHORISATIONS/ROUTES	8)	Operating Licence Number: LGKZN0103000063
9)	Vehicle Type: MINIBUS	10)	1 X 15 (SEATED) + 0 (STANDING)
11)	Region: AMAJUBA		
12.1	K2NPR32000882OL98665 - OSIZWENI TO NEWCASTLE MALL. FROM OSIZWENI TAXI RANK PICK UP PASSENGERS AT OBI STREET, L PICK UP PASSENGERS, PASS MADADENI INTERSECTION, LEFT TO NT NEWCASTLE MALL AND RETURN ON THE SAME ROUTE.		

		<b>transport</b> Department: Transport <b>Province of KwaZulu-Natal</b>		GAZETTE LGKZNG22-2019-AUG REGION: ALL
1)	Application Num	ber: APP0111265	2)	Gazette Number: LGKZNG22-2019-AUG
3)	Applicant: GM Mi ID NO. 691006525 Association: NOT	60080	4)	Applicant Address: 14 KRISHNAN ROAD NORTHDALE PIETRMARITZBURG 3201
5)	Existing Licence ID NO. NOT APPL	Holder: NOT APPLICABLE ICABLE	6)	Existing Licence Holder Address: NOT APPLICABLE
7)	Type of application	on: NEW OPERATING LICENCE	8)	Operating Licence Number: 1318795
9)	Vehicle Type: MO	TORCAR	10)	1 X 4 (SEATED) + 0 (STANDING)
11)	Region: UMGUNG	GUNDLOVU		
12.1	KZPRERC2778851 RETURN.	- FROM 14 KRISHNAN ROAD AT PIETERMARITZ	BURG TO POINTS	WITHIN A RADIUS OF 50 (FIFTY) KILOMETERES THEREFROM AND

		transport		GAZETTE
2		Department: Transport <b>Province of KwaZulu-Natal</b>		LGKZNG22-2019-AUG REGION: ALL
	Application Nur		•	Caratta Number L CKZNC22 2010 ALIC
1) 3) 5)	Applicant: SELV ID NO. 67031352 Association: NO	222084 DRTHERN SUBURBS TAXI ASSOCIATION <b>e Holder:</b> RG NAICKER	2) 4) 6)	Gazette Number: LGKZNG22-2019-AUG Applicant Address: SS BRIXHAM ROAD ORIENT HEIGHTS 3201 Existing Licence Holder Address: 55 BRIXHAM ROAD ORIENT HEIGHTS,PMBURG KWAZULU NATAL KWA-ZULU NATAL
7)	Type of applicate LICENCE	tion: DECEASED TRANSFER AND NEW OPERATING	8)	3201 Operating Licence Number: LKNKZN0113042
9) 11)	Vehicle Type: M Region: UMGUN		10)	1 X 9-16 (SEATED) + 0 (STANDING)
12.1	22068T22068T00	0053107 - NORTHDALE NO.5 – NEWHOLME WAY TO FREEDO	M SQUA	RE TERMINAL
	INBOUND: MAR	S/PLUTO (KPR0016) TO FREEDOM SQUARE TERMINAL NO2 -	OFF CH	IURCH (KPC0001)
	FROM MARS, BO	OMBAY, NEWHOLME, BALHAMBRA, NAIDOO, CHOTA MOTALA	A (OLD C	BREYTOWN), CHURCH.
	OUTBOUND: FR	EEDOM SQUARE TERMINAL NO2 – OFF CHURCH (KPC0001)	TO MAR	S/PLUTO (KPX0016)
	BALHAMBRA, NI ALTERNATIVE F OUTBOUND: A. RESTRICTIONS ONLY OFF-LOAI OHRTMANN RO SECONDARY RI ALLANDALE ; KI PLUTO : MARS - BAIJOO : ALLAN BANGALORE : E BEREA : BALHA BOMBAY : KING BOSHOF: CHUR CYPRUS DECCAN : HELE EAST: CHURCH	EWHOLME, BOMBAT, BÖMBAY, MARS. ROUTINGS. CHURCH, GREYTOWN, OLD GREYTOWN. DING OF PASSENGERS IS PERMITTED ALONG GREYTOWN I AD FROM MANNING AVENUE TO ECHO ROAD. DUTES: HAN -OLD GREYTOWN - TAURUS IDALE : NAIDOO IALBAMBRA - STELLA MBRA - STELLA STON - NEWHOLME ICH - LOOP INA - KINGSTON -LOOP INA - KINGSTON -LOOP		THA (GREYTOWN), CHOTA MOTALA (OLD GREYTOWN), NADIOO,
12.2	KINGSTON OLD GREYTOW MAINING: EAST LOCIA : MARTH/ LUCKNOW MAGPIE MAINING: EAST MARS MARTHA : LUCI/ NUSFAIRO MINERVA: MAR' MYSORE : OLD NAIDOO : KHAN NEWHOLME : BI OLD GREYTOW OLD GREYTOW OLD GREYTOW DLD GEYTOWN PANSY REGINA : MAGP SILVER STELLA TAURUS TULSHI VALDA.	ALE – OLD GREYTOWN N: MANCHESTER – LOOP -ORTHMANN MURPHY – EAST A– BOMBAY -ORTHMANN A– TULSHI THA - MARTHA GREYTOWN – TULSHI – OLD GREYTOWN OMBAY SILVER N : KHAN – NAIDOO : MANCHESTER – NEW GREYTOWN		
		RN SUBURBS TAXI RANK TO POINTS WITHIN THE PROVINCE	OF KW	AZULU NATAL ONLY. NO PICKING UP OR SETTING DOWN OF

		transport		GAZETTE
3		Department:		LGKZNG22-2019-AUG
4	ALL SUIT SUIT	Transport Province of KwaZulu-Natal		REGION: ALL
1)	Application Num	<b>1ber:</b> APP0113685	2)	Gazette Number: LGKZNG22-2019-AUG
3)	Applicant: ES No ID NO. 63042460 Association: MP		4)	Applicant Address: P O BOX 27 HAMMERSDALE DURBAN KWA-ZULU NATAL
5)	Existing Licence ID NO. NOT APP	Holder: NOT APPLICABLE	6)	3699 Existing Licence Holder Address: NOT APPLICABLE
7)	Type of applicat	ion: ADD AUTHORISATIONS/ROUTES	8)	Operating Licence Number: LKNKZN0110922
9)	Vehicle Type: NO		10)	1 X 14 (SEATED) + 0 (STANDING)
11)	Region: DURBA			
12.1	8. FROM MPUMA LEFT M13, PASS	0052046 - MPUMALANGA TAXI RANK TO PINETOWN. LANGA TAXI RANK ON MEYIWA MAIN ROAD, TURN LEFT20 EVERTON, MAYTIME STORES, KLOOF, LEFT TURN OLD MA ET BUS RANK AND RETURN BACK ON THE SAME ROUTE TO	AIN ROAD	ET, TURN RIGHT 74095 STREET, TURN RIGHT P385, TURN RIGHT N3, ), RIGHT ANDERSON ROAD, LEFT TURN STANFIELD LANE, RIGHT ITS WITHIN MPUMALANGA.
12.2	22065K2206R400	052047 - MPUMALANGA TO WESTMEAD		
	PASS MARIANHI	LL TOLL PLAZA, LEFT RICHMOND ROAD, LEFT WESTMEAD	ROAD, LI	TURN RIGHT 74095 STREET, TURN RIGHT P385, TURN RIGHT N3, EFT ALEXANDER ROAD, RIGHT TRAFFORD ROAD, LEFT RICHMOND AND RETURN BACK ON THE SAME ROUTE TO ALL UNITS WITHIN
12.3	22065P22065Q00	0052034 - MPUMALANGA TAXI RANK TO CATO RIDGE AND A	ABBATOIF	<del>.</del>
		ANGA TAXI RANK– MEYIWA MAIN ROAD, TURN LEFT 2011 S 8 / EDDY HAGAN, DRIVE INTO CATO RIDGE ABBATTOIR TAX		URN RIGHT74095 STREET, TURN LEFT P385 BECOMING R103/P1-3, ND RETURN BACK ON THE SAME ROUTE.
12.4	22065P22065P00	052035 - MPUMALANGA TAXI RANK TO UMLAAS ROAD.		
	P385, TURN LEF			IURN LEFT2011 STREET, TURN RIGHT74095 STREET, TURN LEFT
	MEYIWA MAIN R			DGE OFF-RAMP- JOIN R103, TURN RIGHT GEORGEDALE ROAD,
12.5		052043 - MPUMALANGA TO HAMMERSDALE	IALANOA	
	TURN KELY ROA	MPUMALANGA TAXI RANK ON MEYIWA MAIN ROAD, TURN .D, TURN LEFT ANDERSON ROAD ELANGENI INDUSTRIES A NCLUDING EMALANGENI)	LEFT201 AND RETU	1 STREET, TURN RIGHT 74095 STREET, TURN RIGHT P385, RIGHT JRN BACK ON THE SAME ROUTE TO ALL UNITS WITHIN
12.6	22065K2206LS00	052048 - MPUMALANGA TAXI RANK TO DURBAN.		
	FROM MPUMALANGA TAXI RANK ON MEYIWA MAIN ROAD, TURN LEFT2011 STREET, TURN RIGHT 74095 STREET, TURN RIGHT P385, TURN RIGHT N3, PASS MARRIANHILL TOLL PLAZA, OR N3, LEFT M13, LEFT OLD MAIN ROAD PINETOWN, RIGHT STAPLETON ROAD, LEFT M13, LEFT N3, TURN LEFT INTO BEREA ROAD NORTH, RIGHT INTO BEREA ROAD, INTO WEST STREET, LEFT TURN RUSSELL STREET AND RANK AT THE INTERSECTION OF RUSSELL STREET AND PINE STREET.			
	ALTERNATIVE R	OUTE.		
	SMITH STREET,		AS ABOVE	IGHT INTO GREY STREET, BECOMING BROAD STREET, RIGHT TURN , RETURN TRIP- FROM RANK AT THE INTERSECTION OF PINE JTE AS THE FORWARD TRIP.

		<b>transport</b> Department: Transport Province of KwaZulu-Natal		GAZETTE LGKZNG22-2019-AUG REGION: ALL
1)	Application Nun	nber: APP0113864	2)	Gazette Number: LGKZNG22-2019-AUG
3)	Applicant: J SAN ID NO. 62060750 Association: NC	08083	4)	Applicant Address: 38 PLYMOTH RD PMBURG 3201
5)	Existing Licence ID NO. NOT APP	• Holder: NOT APPLICABLE LICABLE	6)	Existing Licence Holder Address: NOT APPLICABLE
7)	Type of applicat	ion: NEW OPERATING LICENCE	8)	Operating Licence Number: 1284761
9)	Vehicle Type: M	ETERED TAXI	10)	1 X 0-8 (SEATED) + 0 (STANDING)
11)	Region: UMGUN	IGUNDLOVU		
12.1		64 - FROM LONGMARKET STREET TAXI RANK N D RETURN TO LONGMARKET STREET TAXI RAI		ZBURG TO POINTS WITHIN A RADIUS OF 30 (THIRTY) KILOMETRES ARITZBURG.

		<b>transport</b> Department: Transport Province of KwaZulu-Natal		GAZETTE LGKZNG22-2019-AUG REGION: ALL
1)	Application Nun	nber: APP0113867	2)	Gazette Number: LGKZNG22-2019-AUG
3)	Applicant: J SAN ID NO. 62060750 Association: NC	08083	4)	Applicant Address: 38 PLYMOTH RD PMBURG 3201
5)	Existing Licence ID NO. NOT APP	• Holder: NOT APPLICABLE LICABLE	6)	Existing Licence Holder Address: NOT APPLICABLE
7)	Type of applicat	ion: NEW OPERATING LICENCE	8)	Operating Licence Number: 1284762
9)	Vehicle Type: M	ETERED TAXI	10)	1 X 0-8 (SEATED) + 0 (STANDING)
11)	Region: UMGUN	IGUNDLOVU		
12.1		4 - FROM LONGMARKET STREET TAXI RANK NO. D RETURN TO LONGMARKET STREET TAXI RANK		ZBURG TO POINTS WITHIN A RADIUS OF 30 (THIRTY) KILOMETRES ARITZBURG.

		<b>transport</b> Department: Transport Province of KwaZulu-Natal		GAZETTE LGKZNG22-2019-AUG REGION: ALL
1)	Application Num	nber: APP0113872	2)	Gazette Number: LGKZNG22-2019-AUG
3)	Applicant: J SAN ID NO. 62060750 Association: NC	08083	4)	Applicant Address: 38 PLYMOTH RD PMBURG 3201
5)	Existing Licence ID NO. NOT APP	Holder: NOT APPLICABLE LICABLE	6)	Existing Licence Holder Address: NOT APPLICABLE
7)	Type of applicat	ion: NEW OPERATING LICENCE	8)	Operating Licence Number: 1284838
9)	Vehicle Type: M	ETERED TAXI	10)	1 X 0-8 (SEATED) + 0 (STANDING)
11)	Region: UMGUN	GUNDLOVU		
12.1		4 - FROM LONGMARKET STREET TAXI RANK NO D RETURN TO LONGMARKET STREET TAXI RAN		ZBURG TO POINTS WITHIN A RADIUS OF 30 (THIRTY) KILOMETRES ARITZBURG.

		<b>transport</b> Department: Transport Province of KwaZulu-Natal		GAZETTE LGKZNG22-2019-AUG REGION: ALL
1)	Application Nun	nber: APP0113878	2)	Gazette Number: LGKZNG22-2019-AUG
3)	Applicant: J SAN ID NO. 62060750 Association: NC	08083	4)	Applicant Address: 38 PLYMOTH RD PMBURG 3201
5)	Existing Licence ID NO. NOT APP	• Holder: NOT APPLICABLE LICABLE	6)	Existing Licence Holder Address: NOT APPLICABLE
7)	Type of applicat	ion: NEW OPERATING LICENCE	8)	Operating Licence Number: 1250759
9)	Vehicle Type: M	ETERED TAXI	10)	1 X 0-8 (SEATED) + 0 (STANDING)
11)	Region: UMGUN	IGUNDLOVU		
12.1		4 - FROM LONGMARKET STREET TAXI RANK NO. ID RETURN TO LONGMARKET STREET TAXI RANK		ZBURG TO POINTS WITHIN A RADIUS OF 30 (THIRTY) KILOMETRES ARITZBURG.

		transport         Department:         Transport         Province of KwaZulu-N	latal		GAZETTE LGKZNG22-2019-AUG REGION: ALL
Ар	plication Num	ber: APP0113987		2)	Gazette Number: LGKZNG22-2019-AUG
ID I	plicant: TGA F NO. 2012/1927 sociation: NO			4)	Applicant Address: 20 THE AVENUE EAST ROAD PROSPECTON ISIPINGO 4133
	sting Licence NO. 74100252	Holder: L GOVENDER 58082		6)	Existing Licence Holder Address: 9 HILL PARK CLOSE SASTRI PARK PHOENIX
Тур	pe of applicati	on: NORMAL TRANSFER AND	D CONVERSION	8)	4000 Operating Licence Number: 1294834
Vel	hicle Type: BU	IS		10)	1 X 61 (SEATED) + 27 (STANDING)
<u> </u>	gion: NINGIZN				
PI R( 1. A) B)	ERSONS AND T OUTE SCHEDU TERMINAL PO INWARDS: SC OUTER AT THI UTWARDS:	DLDIERS WAY BUS RANK E CORNER OF ROAD 742 AND RC	NIT 7) CHATSWORTH TOW	VNSHIP	'SWORTH TOWNSHIP LEOPOLD STREET, INTO MARKET ROAD, INTO WARWICK AVENU
(A A S J V R J I N	LTERNATIVELY VENUE, (ALTER LONG WARWIC YDNEY ROAD A JNCTION WITH .C.DRIVE TO ITS OAD INTO HIGG JNCTION WITH IWARDS:	() SOLDIERS WAY BUS RANK, IN NATIVELY) SOLDIERS WAY BUS K AVENUE TO ITS JUNCTION WIT LONG SYDNEY ROAD TO ITS JUI SARNIA ROAD, ALONG SARNIA F S JUNCTION WITH SOUTH COAS SINSON HIGHWAY ALONG HIGGIN ROAD 701 TO THE OUTER TERM	TO QUEEN STREET INTO RANK INTO QUEEN STRE TH SMITH STREET ACROS NCTION WITH UMBILO RC ROAD, INTO LINK ROAD, T T ROAD, ALONG SOUTH ( NSON HIGHWAY TO ITS JI IINAL POINT.	RUSSELL EET INTO A SS SMITH S DAD (ALTEI TO ITS JUN COAST ROA UNCTION N	STREET, INTO LEOPOLD STREET INTO MARKET ROAD, WARWIC ALBERT STREET INTO LEOPOLD STREET INTO WARWICK AVENU STREET INTO WILLIAMS ROAD ALONG WILLIAMS ROAD INTO RNATIVELY GLASTONBURY PLACE) ALONG UMBILO ROAD TO IT ICTION WITH EDWIN SWALES V.C DRIVE ALONG EDWIN SWALES AD TO ITS JUNCTION WITH GRIMSBY ROAD, ALONG GRIMSBY WITH ARENA PARK DRIVE ALONG ARENA PARK DRIVE TO ITS
HI CI AI S` AI TI M RI TI	IGGINSON HIGH OAST ROAD AL LONG SARNIA F YDNEY ROAD, J LICE STREET A HE SERVICE AF UTUAL AGREEI OUTE: ERMINAL POINT	HWAY ALONG HIGGINSON HIGHV ONG SOUTH COAST ROAD TO IT ROAD, TO ITS JUNCTION WITH UI ALONG SYDNEY ROAD TO ITS JU LONG ALICE STREET INTO OLD F RE TO BE COMMUNAL TIME TABL MENT BETWEEN THE BUS OPER.	VAY TO ITS JUNCTION WI 'S JUNCTION WITH EDWII MBILO ROAD ALONG UME JINCTION WITH SMITH STF FORT ROAD RIGHT INTO .E- POSITIONS TO BE RO	ITH GRIMS N SWALES BILO ROAD REET ACRO SOLDIERS	ARK DRIVE ALONG ARENA PARK DRIVE TO ITS JUNCTION WITH SBY ROAD ALONG GRIMSBY ROAD TO ITS JUNCTION WITH SARNA RO V.C.DRIVE INTO LINK ROAD TO ITS JUNCTION WITH SARNA RO ) (ALTERNATIVELY GLASTONBURY PLACE) TO ITS JUNCTION WI OSS WARWICK AVENUE ALONG WARWICK AVENUE RIGHT INTO SWAY THEN INTO SOLDIERS WAY BUS RANK. I A WEEKLY BALLOT. RANK MANAGERS TO BE APPOINTED ON
0	UTWARDS:	NCTION OF CHATSWORTH CIRCL			TREET, MARKET ROAD, WARWICK AVENUE.
AI	LTERNATIVE:				D STREET, MARKET ROAD, WARWICK AVENUE.
AI	LTERNATIVE:		-		) STREET, MARKET ROAD, WARWICK AVENUE.
T( El JL JL	O ITS JUNCTION DWIN SWALES JNCTION WITH JNCTION WITH	N WITH UMBILO ROAD ALONG UN V.C. DRIVE ALONG EDWIN SWAL GRIMSBY ROAD ALONG GRIMSB	MBILO ROAD TO ITS JUNC .ED V.C.DRIVE TO ITS JUN 3Y ROAD TO ITS JUNCTIO ENA PARK DRIVE TO ITS 、	CTION WITH NCTION WI N WITH HIN JUNCTION	DAD, TO ITS JUNCTION WITH GALE STREET ALONG GALE STREE H SARNIA ROAD ALONG SARNIA ROAD TO ITS JUNCTION WITH ITH SOUTH COAST ROAD ALONG SOUTH COAST ROAD TO ITS IGGINSON HIGHWAY ALONG HIGGINSON HIGHWAY TO ITS WITH TRISULA AVENUE ALONG TRISULA AVENUE TO ITS 'ER TERMINLA POINT.
AI		ON HIGHWAY TO ITS JUNCTION	WITH ARENA PARK DRIVE	E ALONG A	ARENA PARK DRIVE TO THE OUTER TERMINAL POINT.
AI S`	LONG WARWIC				STREET INTO WILLIAMS ROAD ALONG WILLIAMS ROAD INTO ALONG THE ROUTE DESCRIBED ABOVE TO OUTER TERMINAL.
FF JU JU V. AI W	ROM OUTER TE S JUNCTION W JNCTION WITH JNCTION WITH C.DRIVE TO ITS JNCTION WITH LONG ALICE ST /AY BUS RANK.	ITH TRISULA AVENUE, ALONG TH HIGGINSON HIGHWAY) ALONG H SOUTH COAST ROAD ALONG SC S JUNCTION WITH SARNIA ROAD BEREA ROAD ALONG BEREA RO REET RIGHT INTO GREY STREE	RISULA AVENUE TO ITS J HIGGINSON HIGHWAY TO DUTH COAST ROAD TO IT 9, ALONG SARNIA ROAD T DAD TO ITS JUNCTION WI	UNCTION ITS JUNCT S JUNCTIC O ITS JUN TH WARWI	ISON HIGHWAY (ALTERNATIVE ALONG CHATSWORTH CIRCLE TO WITH ARENA PARK DRIVE, ALONG ARENA PARK DRIVE TO ITS TION WITH GRIMSBY ROAD, ALONG GRIMSBY ROAD TO ITS ON WITH EDWIN SWALES V.C. DRIVE ALONG EDWIN SWALES ICTION WITH UMBILO ROAD ALONG UMBILO ROAD TO ITS ICK AVENUE ALONG WARWICK AVENUE RIGHT INTO ALICE STRE O VICTORIA STREET, ALONG VICTORIA STREET INTO SOLDIERS
FF S` S W	YDNEY ROAD T TREET ALONG / /AY BUS RANK.	O ITS JUNCTION WITH SMITH ST ALICE STREET RIGHT INTO GRE	REET ACROSS SMITH ST Y STREET ALONG GREY	TREET INTO STREET IN	JMBILO ROAD, TO ITS JUNCTION WITH SYDNEY ROAD ALONG O WARWICK AVENUE ALONG WARWICK AVENUE RIGHT INTO AL ITO VICTORIA STREET ALONG VICTORIA STREET INTO SOLDIER
	N MUTUAL AGF OUTE:	REEMENT BETWEEN BUS OPERA	TORS CONCERNED.		TED ON A WEEKLY BALLOT. RANK MANAGERS TO BE APPOINT
R			SONAL EFFECTS FROM [	DURBAN T	O CHATSWORTH TOWNSHIP UNIT6 AND RETURN.
R C 1. IN O		STREET BUS RANK ON OF ROAD 336 AND 601			



transport Department:

Transport

## GAZETTE

LGKZNG22-2019-AUG

Province of KwaZulu-Natal

**REGION: ALL** 

TO ITS JUNCTION WITH SMITH STREET ACROSS SMITH STREET INTO SYDNEY ROAD ALONG SYDNEY ROAD TO ITS JUNCTION WITH UMBILO ROAD, ALONG UMBILO ROAD TO ITS JUNCTION WITH SARNIA ROAD, ALONG SARNIA ROAD TO ITS JUNCTION WITH EDWIN SWALES V.C.DRIVE TO ITS JUNCTION WITH SOUTH COAST ROAD, ALONG SOUTH COAST ROAD TO ITS JUNCTION WITH GRIMSBY ROAD ALONG GRIMSBY ROAD TO ITS JUNCTION WITH HIGGINSON HIGHWAY ALONG HIGGINSON HIGHWAY TO ITS JUNCTION WITH SLIPWAY ALONG SLIPWAY TO ITS JUNCTION WITH ROAD ROAD 601 TO ITS JUNCTION WITH ROAD 602 ALONG ROAD 602 TO ITS JUNCTION WITH ROAD 336 ALONG ROAD 336 TO THE TERMINUS. ALTERNATIVELY, ALONG THE SLIPWAY TO ITS JUNCTION WITH ROAD 601 TO THE TERMINUS.

ALLERNATIVELY, ALONG THE SLIPWAY TO ITS JUNCTION WITH ROADOT ALONG ROAD 601 TO THE TERMINUS. INWARDS: FROM THE TERMINUS ALONG ROAD 601 TO ITS JUNCTION WITH THE SLIPWAY ALONG THE SLIPWAY TO ITS JUNCTION WITH THE HIGGINSON HIGHWA' ALTERNATIVELY ALONG ROAD336 TO ITS JUNCTION WITH ROAD 602 ALONG ROAD 602 TO ITS JUNCTION WITH ROAD 601 ALONG ROAD 601 TO ITS JUNCTION WITH THE SLIPWAY ALONG THE SLIPWAY TO ITS JUNCTION WITH HIGGINSON HIGHWAY AND THENCE TO INNER TERMINAL VIA OUTWARDS IPOLITE DECODIED ADOVE ROUTE DESCRIBED ABOVE

THIS AUTHORITY IS SUBJECT TO RESTRICTION THAT ON TRIPS TO CHATSWORTH NO PASSENGERS BE SET DOWN ALONG SOUTH COAST ROAD AND THAT ON TRIPS FROM CHATSWORTH NO PASSENGERS BE PICKED UP ALONG SOUTH COAST ROAD- THAT THE SERVICE ARE TO BE PER COMMUNAL TIME TABLE – POSITIONS TP BE ROTATED ON A WEEKLY BALLOT. RANK MANAGERS TO BE APPOINTED ON MUTUAL AGREEMENT BETWEEN THE BUS OPERATORS CONCERNED.

ROUTE DURBAN TO CHATSWORTH TOWNSHIP UNIT7

1. TERMINAL POINTS A. INNER: VICTORIA STREET BUS RANK

B. OUTER: AT THE CORNER OF ROAD742 AND ROAD 701. OUTER:

FROM VICTORIA STREET BUS RANK ALONG VICTORIA STREET TO ITS JUNCTION WITH WARWICK AVENUE ALONG WARWICK AVENUE TO ITS JUNCTION WITH SMITH STREET ACROSS SMITH STREET TO ITS NUNCTION WITH SYDNEY ROAD TO ITS JUNCTION WITH UMBILO ROAD, ALONG UMBILO ROAD TO ITS JUNCTION WITH SARNIA ROAD ALONG SARNIA ROAD TO ITS JUNCTION WITH EDWIN SWALES V.C.DRIVE ALONG EDWIN SWALES V.C.DRIVE TO ITS JUNCTION WITH SOUTH COAST ROAD ALONG SOUTH COAST ROAD TO ITS JUNCTION WITH GRIMSBY ROAD ALONG GRIMSBY ROAD TO ITS JUNCTION WITH HIGGINSON HIGHWAY ALONG HIGGINSON HIGHWAY TO ITS JUNCTION WITH THE SLIPWAY THEN ALONG THE SLIPWAY TO ITS JUNCTION WITH ROAD 601 ALONG ROAD 601 TO ITS JUNCTION WITH ROAD 701 THENCE ROAD 701 TO OUTER TERMINAL.

INWARDS: VIA THE ABOVE ROUTES

THIS AUTORITY IS SUBJECT TO THE RESTRICTION THAT ON TRIPS FROM DURBAN NO PASSENGERS TO BE SET DOWN UNTIL CLAIRWOOD HOSPITAL HAS BEEN REACHED. AND ON THE TRIPS FROM UNIT7 NO PASSENGERS BE PICKED UP AFTER CLAIRWOOD HOSPITAL HAS BEEN PASSED. THAT THE SERVICE ARE TO BE PER COMMUNAL TIMETABLE -POSITIONS TO BE ROTATED ON A WEEKLY BALLOT. RANK MANAGERS TO BE APPOINTED ON MUTUAL AGREEMENT BETWEEN THE BUS OPERATORS CONCERNED.

ROUTE OUTWARD:

FROM SOLDIERS WAY BUS RANK INTO QUEEN STREET INTO FIELD STREET INTO LEOPOLD STREET INTO MARKET ROAD INTO WARWICK AVENUE, ALTERNATIVELY:

SOLDIERS WAY BUS RANK INTO QUEEN STREET INTO RUSSELL STREET INTO LEOPOLD STREET INTO MARKET ROAD INTO WARWICK AVENUE

ALTERNATIVELY: SOLDIERS WAY BUS RANK INTO QUEEN STREET INTO ALBERT STREET INTO LEOPOLD STREET INTO MARKET ROAD INTO WARWICK AVENUE ALONG WARWICK AVENUE INTO LINK ROAD INTO MARKET ROAD TO ITS JUNCTION WITH WEST STREET ACROSS WEST STREET, ACROSS SMITH STREET INTO WILLIAMS ROAD INTO SYDNEY ROAD,

ALTERNATIVELY MARKET ROAD ACROSS WEST STREET INTO SMITH STREET INTO SYDNEY ROAD ALONG SYDNEY ROAD LEFT INTO FRANCOIS ROAD, RIGHT INTO MAYDON ROAD, ALONG MAYDON ROAD INTO SOUTH COAST ROAD ALONG SOUTH COAST ROAD RIGHT INTO GRIMSBY ROAD ALONG GRIMSBY ROAD INTO HIGGINSON HIGHWAY ALONG HIGGINSON HIGHWAY TO ITS JUNCTION WITH ARENA PARK DRIVE INTO ARENA PARK DRIVE ALONG ARENA PARK DRIVE TO ITS JUNCTION WITH ROAD 701 INTO ROAD 701 ALONG ROAD 701 TO THE OUTER TERMINAL POINT. INWARDS:

FROM THE OUTER TERMINAL POINT ALONG ROAD 701 TO ITS JUNCTION WITH ARENA PARK DRIVE ALONG ARENA PARK DRIVE TO ITS JUNCTION WITH HIGGINSON HIGHWAY INTO HIGGINSON HIGHWAY ALONG HIGGINSON HIGHWAY INTO GRIMSBY ROAD LEFT INTO SOUTH COAST ROAD ALONG SOUTH COAST ROAD INTO MAYDON ROAD TURN RIGHT INTO FRANCOIS ROAD, ALONG FRANCOIS ROAD TURN RIGHT INTO UMBILO ROAD ALONG UMBILO ROAD INTO GALE STREET ACROSS SMITH STREET ACROSS WEST STREET INTO WARWICK AVENUE ALONG WARWICK AVENUE RIGHT INTO ALICE STREET ALONG ALICE STREET INTO OLD FORT ROAD RIGHT INTO SOLDIERS WAY INTO SOLDIERS WAY BUS RANK.

THE SERVICE ARE TO BE PER COMMUNAL TIME TABLE- POSITION TO BE ROTATED IN A WEEKLY BALLOT. RANK MANAGERS APPOINTED ON MUTUAL AGREEMENT BETWEEN BUS OPERATORS CONCERNED. ROUTE

INWARDS

FROM TERMINAL POINT AT THE CORNER OF ROAD701 AND ROAD 742 ALONG ROAD 701 INTO ARENA PARK DRIVE INTO CHATSWORTH CIRCLE TURN LEFT INTO TRANQUIL STREET, MAIN ROAD INTO JOYHURST STREET, CHATSWORTH CIRCLE NEAR HARK KRISHNA TEMPLE TURN RIGHT INTO ROAD 337 ONTO HIGGINSON HIGHWAY VIA UNIT5/6 ON RAMP INTO GRIMSBY ROAD TURN LEFT INTO SOUTH COAST ROAD TURN LEFT INTO EDWIN SWALES V.C. DRIVE, INTO SARNIA ROAD, INTO UMBILO ROAD, BEREA ROAD, WARWICK AVENUE RIGHT TURN INTO ALICE STREET RIGHT TURN INTO SOLDIERS WAY BUS TERMINUS.

OUTWARDS: FROM SOLDIERS WAY INTO QUEEN STREET INTO RUSSELL STREET INTO LEOPOLD STREET INTO MARKET ROAD, INTO WARWICK AVENUE TO JUNCTION WITH SMITH STREET ACROSS SMITH STREET TO WILLIAMS ROAD INTO SYDNEY ROAD, UMBILO ROAD, SARNIA ROAD, EDWIN SWALES V.C. DRIVE RIGHT TURN INTO SOUTH COAST ROAD INTO GRIMSBY ROAD, HIGGINSON HOGHWAY, UNIT5/6 OFF-RAMP ROAD 337, CHATSWORTH CIRCLE, ARENA PARK DRIVE TERMINUS AT ROAD701 AND ROAD 742 CORNERS.

PERSONS WHO HAVE ORGANISED THEMSELVES INTO A GROUP AND THEIR PERSONAL EFFECTS FROM POINTS WITHIN THE MAGISTERIAL DISTRICT OF CHATSWORTH TO POINTS WITHIN THE REPUBLIC OF SOUTH AFRICA AND RETURN. SUBJECT TO THE EXPLICIT CONDITION THAT THE CONVEYANCE OF SUCH A GROUP OF PERSONS MAY ONLY BE TAKEN IF THE SAME GROUP OF PERSONS UNDERTAKE THE FORWARD JOURNEY AND THE RETURN JOURNEY AS A PARTY FOR THE EXCLUSIVE MUTUAL PURPOSE TO ATTEND ONE

OF THE FOLLOWING OCCASIONS: I) A WEDDING

II) A FUNERAL

III) A FUNERAL III) A RELIGIOUS GATHERING IV) A SPORTS MEETING, EITHER AS COMPETITORS OR AS SPECTATORS V) A PICNIC OR ANY OTHER SIMILAR FORM OF ORGANISED AMUSEMENT OR RECREATION.

		<b>transport</b> Department: Transport		GAZETTE LGKZNG22-2019-AUG REGION: ALL
	ASSELATIONE SALE	Province of KwaZulu-Natal		
1) 3)	Applicant: G BR ID NO. 50011251		2) 4)	Gazette Number: LGKZNG22-2019-AUG Applicant Address: LOT 11 BLOCK B PORTION F OAKFORD VERULAM 4339
5)	Existing Licence ID NO. NOT APP	Holder: NOT APPLICABLE LICABLE	6)	Existing Licence Holder Address: NOT APPLICABLE
7)	Type of applicat	ion: NEW OPERATING LICENCE	8)	Operating Licence Number: LKNKZN0152621
9)	Vehicle Type: MI	NIBUS	10)	1 X 15 (SEATED) + 0 (STANDING)
11)	Region: GREATE	ER NORTH		
12.1	FROM IRELAND ROAD, TURN LEI LEFT D1514, TUF OR FROM IRELAND PASS CANELAND	ET AT CEMETARY ROAD, TURN LEFT AT 1900, PASS CANELA RN AROUND AT DI570 AND RETURN TO VERLAM ON THE SA	NDS, CO ME ROU N RIGHT	INTO INANDA ROAD, TURN RIGHT INTO RI02, TURN LEFT AT P100,
12.2	FROM NDWEDW COTTONLANDS, IRELAND STREE JOINING M41 EIT TURN LEFT GRE ALTERNATIVE FROM M41, TURI PRINCE EDWARI NDWEDWE COU TURN LEFT INTC	T, TURN AROUND AT THE RANK AND PROCEED STRAIGHT HER TURN LEFT INTO N2 SOUTHBOUND, LEFT NORTH COA Y STREET, TURN RIGHT PRINCE EDWARD STREET AND RA N LEFT M4, JOINING STANGER STREET, TURN RIGHT INTO D STREET AND RANK3.2.FROM NDWEDWE MISSION ON D15 RT, COTTONLANDS, CANELANDS, TURN RIGHT INTO CEME	ING SHA ON IREL AST ROA NK ORDINAI 514, TURI TARY RO	, PASS NDWEDWE TAXI RANK, NDWEDWE COURT, LIMAR ROAD, TURN LEFT, PASS MOSS STREET, TURN LEFT INTO AND STREET, TURN RIGHT INTO INANDA ROAD, TURN LEFT IRO2, D BECOMING UMGENI ROAD, TURN RIGHT LEOPOLD STREET, NCE ROAD, TURN LEFT INTO GREY STREET, TURN RIGHT INTO N LEFT P100, PROCEED STRAIGHT TO NDWEDWE TAXI RANK, DAD BECOMING SHALIMAR ROAD, TURN LEFT INTO MOSS STREET, IRAIGHT ON IRELAND STREET, JOINING OLD MAIN ROAD (M27),
12.3	FROM IRELAND SHALIMAR BECC TONGAAT TAXI F FROM IRELAND	DMING CEMETARY ROAD, TURN RIGHT INTO P100, TURN LE RANK AND RETURN VIA THE SAME ROUTE.	FT INTO RIGHT II	N RIGHT INTO MOSS STREET AT FOUR WAY STOP, TURN RIGHT INT R102, PROCEED TO TONGAAT, TURN LEFT TO MARKET LANE TO NTO INANDA ROAD, AT THE ROBOT, TURN RIGHT INTO R02 AND ETURN VIA THE SAME ROUTE.
12.4	5.1. FROM IRELA SHALIMAR ROAL RIGHT INTO BAL 5.2.FROM IRELA 5.1.5.3.FROM IRE	D, JOINING CEMETARY ROAD, TURN RIGHT INTO P100, TURI COM STREET AND RANK AT MARKET PLAZA AND RETURN ND STREET TAXI RANK PROCEED TOWARDS BP GARAGE,	N LEFT R VIA THE TURN RIG BP GAR	GHT INTO INANDA ROAD, TURN RIGHT R102, FROM R102 SAME AS AGE, JOINING OLD MIAN ROAD (M27), TURN LEFT N2, TURN LEFT
12.5	FROM IRELAND SHALIMAR ROAD TURN AROUND A FROM IRELAND	) JOINING CEMETARY ROAD, TURN RIGHT P100, STRAIGHT AT D575 AND RETURN TO VERULAM TAXI RANK ON THE SAI STREET TAXI RANK PROCEED STRAIGHT TO BP GARAGE, <sup>-</sup>	TO JOIN ME ROUT FURN RIG	RIGHT INTO MOSS STREET, AT FOUR WAY STOP, TURN RIGHT INTO WICK STREET (P99), PASSING BARRS FLAT, UMDLOTI SCHOOL, "E. 3HT INTO INANDA ROAD, TURN RIGHT INTO R02, TURN RIGHT INTO \$75 AND RETURN TO VERULAM TAXI RANK ON THE SAME ROUTE.
12.6	FROM IRELAND INTO SHALIMAR ROUTEFROM IRE	ROAD, TURN LEFT INTO CEMETARY ROAD, TURN LEFT P10	0, TURN RAGE, TI	URN RIGHT INTO MOSS STREET, AT FOUR WAY STOP TURN RIGHT LEFT L368 AND RETURN TO VERULAM TAXI RANK ON THE SAME JRN RIGHT INTO INANDA ROAD, TURN RIGHT R102, TURN LEFT E.
12.7	FROM IRELAND SHALIMAR ROAD JOIN D1515, TUR INTO CEMETARY TAXI RANK. FROM IRELAND TURN LEFT EITH	D, TURN LEFT INTO CEMETARY ROAD, TURN LEFT P100, TU IN RIGHT INTO P713, TURN LEFT P100, TURN AROUND AT T Y ROAD, JOINING SHALIMAR ROAD, TURN LEFT INTO MOSS STREET TAXI RANK PROCEED STRAIGHT UP TO BP GARAG IER AT D1601, D1574, ANOTHER LEFT AT D1600 AND D1600 T PROCEED ON P100 AND TURN RIGHT R102, TURN LEFT INT	T, TURN RN LEFT HE NDW STREET GE, TURN TO JOIN I	RIGHT INTO MOSS STREET, AT FOUR WAY STOP TURN RIGHT INTO EITHER AT DI601, D1574 (ANOTHER LEFT AT D1600) AND D1600 TO EDWE TAXI RANK ON P100, PROCEED ON P100 AND TURN RIGHT , TURN LEFT INTO IRELAND STREET AND RANK AT THE VERULAM RIGHT INTO INANDA ROAD, TURN RIGHT R102, TURN LEFT P100, D1515, TURN RIGHT P713, TURN AROUND AT THE NDWEDWE TAXI A ROAD, TURN LEFT INTO IRELAND STREET TAXI RANK AND RANK

2		<b>transport</b> Department: Transport Province of KwaZulu-Natal		GAZETTE LGKZNG22-2019-AUG REGION: ALL
1)	Application Nun	<b>ber:</b> APP0114288	2)	Gazette Number: LGKZNG22-2019-AUG
3)	Applicant: SM N ID NO. 59041853 Association: HL		4)	Applicant Address: P.O. BOX 13 HLUHLUWE KWAZULU-NATAL
5)	Existing Licence ID NO. NOT APP	Holder: NOT APPLICABLE	6)	3960 Existing Licence Holder Address: NOT APPLICABLE
7)	Type of applicat	ion: NEW OPERATING LICENCE	8)	Operating Licence Number: LGKZN0603000738
9)	Vehicle Type: M	NIBUS	10)	1 X 15 (SEATED) + 0 (STANDING)
11)	Region: UMKHA	NYAKUDE		
12.1	FROM HLUHLUW CHARTERS CRE	0051954 - HLUHLUWE TO MTUBATUBA /E TOWN, TURN RIGHT INTO R22 ROAD, PASS MKON EK, SHIKISHELA AREA, TURN LEFT ONTO R618 ROAD 0051955 - HLUHLUWE TO EMPANGENI	GE FARM, TURI TO MTUBATUE	N LEFT ONTO N2 ROAD, PASS BUSHLANDS AREA, MFEKAYI, BA TOWN TAXI RANK AND RETURN USING THE SAME ROUTE.
	MBONAMBI ARE		D ONTO D342 F	ONTO № ROAD PROCEED TO MTUBA, KWAMSANE, MFOLOZI, ROAD, RICHARDSBAY, TURN RIGHT ONTO № ROAD, PASS NSEZI
12.3	2207TM2206LS10051956 - HLUHLUWE TO DURBAN FROM HLUHLUWE TOWN, USING THE SAME ROUTE AS ABOVE ON N2 ROAD, PASS EMPANGENI RAIL, DLANGEZWA, ON R102 ROAD PASS MTHUNZINI TURN LEFT ONTO R66 ROAD, GINGINDLOVU PROCEED TO DOKODWENI, TURN RIGHT ONTO N2 ROAD, TURN LEFT TO TUGELA PLAZA AND RIGHT ONTO 258 ROAD MADADENI, PROCEED TO N2 ROAD, TURN RIGHT ONTO R74 ROAD, TURN RIGHT ONTO D233 ROAD, PROCEED ONTO R102 ROAD, PASS ESHAKA VILLAGE. PROCEED ONTO M4 ROAD BALLITO. PROCEED ONTO N2 ROAD, TASS M43 ROAD TONGAAT.			
12.4			N2 ROAD, PASS	S NGWENI, MHLOSINGA, BAYALA, TURN RIGHT ONTO TO MKHUZE
12.5	FROM HLUHLUW ROAD, PASS EM PLAZA, PROCEE	ELO, BETHAL, KINROSS, LEANDRA, TURN LEFT ONT	D R29 ROAD, TU D, TURN LEFT (	AD, PASS MKUZE, PONGOLA, PIET RETIEF, PROCEED ONTO R29 IRN RIGHT ONTO N17 ROAD, PASS SPRINGS, BRAKPAN TOLL ONTO N17 ROAD PASS CLEVELAND, TURN LEFT ONTO RISSIK T, ENTERING PARK CITY RANK AND RETURN.

		<b>transport</b> Department: Transport Province of KwaZulu-Natal		GAZETTE LGKZNG22-2019-AUG REGION: ALL	
1)	Application Nur	nber: APP0114323	2)	Gazette Number: LGKZNG22-2019-AUG	
3)	Applicant: TV M ID NO. 72031450 Association: ES		4)	Applicant Address: PO BOX 803 ESIKHAWINI, EMPANGENI KWAZULU NATAL	
5)	Existing Licenc ID NO. NOT APF	e Holder: NOT APPLICABLE PLICABLE	6)	3887 Existing Licence Holder Address: NOT APPLICABLE	
7)	Type of applica	tion: NEW OPERATING LICENCE	8)	Operating Licence Number: LKNKZN0125869	
9)	Vehicle Type: M	INIBUS TAXI	10)	1 X 9-16 (SEATED) + 0 (STANDING)	
11)	Region: UTHUN	IGULU			
12.1	DEPART ESIKH DOWN THE B10 INTO BULLION E	00050647 - ESIKHAWINI TO RICHARDSBAY AWINI TAXI RANK, TURN LEFT INTO MTHOMBO (P106), PAST MADLANKALA, TURN RIGHT INTO 30ULEVARD, THEN TURN LEFT INTO TAXI CITY 00050648 - ESIKHAWINI TO RICHARDS BAY VIA	) R34 (JOHN ROSS PAI ' RANK RICHARDSBAY	) MDLEBE MPUMA (EAST), INTO MELONI (1906). CARRY STRAIGH RKWAY), TURN LEFT WEST CENTRAL ARTERIAL CARRY STRAIG Y, RETURN ALONG THE SAME ROUTE.	т Энт
	THE B10 (P106), ROAD, OFF LOA RETURN. STRAI DOLLAR DRIVE, ROUTE.	PAST MADLANKALA, TURN RIGHT INTO R34 (J DING AT BUS STOP (MARINGINI), GHT ACROSS ALUMINA ALLEE, OFF LOADING TURN RIGHT AND LEFT INTO BULLION BOULE	OHN ROSS PARKWAY AT AMALGAMATED, E	E MPUMA (EAST), INTO MELONI (P106), CARRY ON STRAIGHT DO /), TURN RIGHT INTO ALUMINA ALLEE,100 METRES AWAY FROM ENGINE GARAGE, IKHWEZI DEPORT BELL, SHELL GARAGE, ZCBI T INTO TAXI RANK RICHARDSBAY, AND RETURN ALONG THE S/	I THE F,
12.3	2207YW2207XJ00050650 - ESIKHAWINI TO EMPANGENI RAIL DEPART ESIKHAWINI RANK, TURN LEFT INTO MTHOMBONI ROAD, CARRY STRAIGHT INTO DI567, TURN RIGHT INTO N2 (FREEWAY), TURN LEFT INTO R34 (JOHN ROSS PARKWAY), STRAIGHT INTO TANNER ROAD, OFF LOADING AT KENTUCKY, POST OFFICE, EMRICMOTORS AND TURN LEFT INTO B RANK, OFF LOADING THEN TURN INTO MAIN ROAD, TURN LEFT AND RIGHT GRANTHAM HIGHWAY, BACK INTO R34, TURN RIGHT INTO MAXWELL STREET, THEN LEFT INTO LOT63 TAXI RANK, TURN RIGHT INTO N2 (NGOYA X ROADS) STRAIGHT TO EMPANGNI CIRCLE, LEFT INTO TANNER ROAD, THEN RIGHT INTO B-RANK, TURN RIGHT INTO TANNER ROAD, TURN LEFT INTO MAXWELL STREET, LEFT INTO LOT63, TAXI RANK EMPANGENI AND RETURN ALONG THE SAME ROUTE.				
12.4	DEPART ESIKH PARKWAY), STF	RAIGHT INTO MAIN ROAD, OFF LOADING AT SP	EEDY, TURN LEFT INT	D1567, TURN RIGHT INTO N2, LEFT INTO R34 (JOHN ROSS TO PRESIDENT SWART AVENUE, OFF LOADING AT CENTRAL PA XI RANK EMPANGENI AND RETURN ALONG THE SAME ROUTE.	RK,
12.5	DEPART ESIKH MPEMBENI (LEX	(ON TEA ROOM), TURN BACK ALONG D887, ST RN LEFT INTO WEST CENTRAL ARTERIAL, CAR	ONI ROAD, CARRY ST RAIGHT DOWN THE B1	TRAIGHT ACROSS MDLEBE MPUMA ROBOTS ALONG 1887 TO 10 (P106), PAST MADLANKALA, TURN RIGHT INTO R34 (JOHN RC LLION BOULEVARD, THEN LEFT INTO TAXI CITY RANK RICHARD	)SS SBA`
12.6	DEPART ESIKH STRAIGHT TO M MADLANKAL, TU MOTORS, LEFT	IASONGO X ROADS, TURN LEFT INTO MDLEBE JRN LEFT INTO R34 (JOHN ROSS PARKWAY), T	TO KWAMOLI TEA RO MPUMA, RIGHT INTO URN LEFT INTO TANN ND RIGHT INTO GRAN	DOM AND TURN BACK ALONG D37, TURN LEFT INTO D1597, DMELONI (P106), CARRY STRAIGHT DOWNTHE B10 (P106), PAST VER ROAD, OFFLOADING AT KENTUCKY, POST OFFICE, EMRIC NTAM HIGHWAY, TURN RIGHT INTO MAXWELL STREET, THEN LE	
12.7	2207YW21004R	10050659 - ESIKHAWINI TO DURBAN			
	ROAD, TURN LE	AWINI RANK, CARRY STRAIGHT INTO D1567, TL FT INTO UMGENI ROAD, TURN RIGHT INTO LE DADING AT BEREA NEW MARKET DURBAN, RE	OPOLD STREET, OFF	EEWAY, CARRY ON STRAIGHT AND TURN RIGHT INTO ARGYLE LOADING AT DURBAN STATION, CARRY STRAIGHT TO MARKET ME ROUTE.	



## GAZETTE

LGKZNG22-2019-AUG

**REGION: ALL** 

2.8 2207YW2207YW00050661 - 1.PASSENGERS MAY BE PICKED UP AND/OR SET DOWN ONLY AT DESIGNATED TAXI RANK OR TAXI STOP, WHICH SHALL EXCLUDE BUS STOPS.
2.ENTRY OR RANKING ON PRIVATE PROPERTY IS NOT PERMITTED WITHOUT WRITTEN PERMISSION OF THE LANDLORD, A COPY OF WHICH MUST BE SUPPLIED TO THE BOARD.
3.WITHOUT HAVING ENTERED INTO AN AGREEMENT WITH OTHER OPERATORS ON A COMMON ROUTE, AS CONTEMPLATED BY SECTION88(2)(B) OF ACT 22 OF 2000, THE PICKING UP OR SETTING DOWN OF PASSENGERS ON SUCH ROUTE IS NOT PERMITTED. A COPY OF SUCH AGREEMENT MUST BE SUPPLIED TO THE BOARD.
4.AT RANKS, WHETHER ON – STREET OR OFF – STREET, ONLY THE TAXIS THAT CAN BE ACCOMODATED IN THE DEMARCATED AREA MAY OCCUPY THE RANK, EXCESS VEHICLES MUST HOLD ELSEWHERE AT DESIGNATED HOLDING AREAS.
5.RANK PERMITS OR LETTERS OF AUTHORITY MUST BE PRODUCED IN RESPECT OF ALL RANKS IN MUNICIPAL AREAS, IN PARTICULAR MAJOR TOWNS AND CITIES AND IN PARTICULAR REAS, IN PARTICULAR MAJOR TOWNS AND CITIES AND IN PARTICULAR INTER-PROVINCIAL DESTINATIONS.
6.THE ALLOCATION OF ANY ROUTE OR PORTION OF A ROUTE IS SUBJECT TO THE CONDITION THAT SUCH ROUTE WILL BE INVALID SHOULD IT TRANSPIRE THAT THE ROUTE OR PORTION NERO PROVED AND ALLOCATED IN GOOD FAITH AND THAT SUCH ROUTE WILL BE INVALID SHOULD IT TRANSPIRE THAT THE ROUTE OR PORTION THEREOF WILL, OR HAS CAUSED CONFLICT DU TH HAVING BEEN APPROVED AND ALLOCATED IN INCORRECT OR FALSE INFORMATION SUPPLIED TO THE BOARD OR AS A RESULT OF AN ERROR. IN SUCH INSTANCE THE OPERATING LICENCE MUST BE RETURNED TO THE BOARD FOR CORRECTION.
7.THE VEHICLE MUST BE COVERED BY MOTOR VEHICLE INSURANCE AS WELL AS PERSONAL LLABILITY INSURANCE

		<b>transport</b> Department: Transport Province of KwaZulu-Natal		GAZETTE LGKZNG22-2019-AUG REGION: ALL
1)	Application Nun	nber: APP0114364	2)	Gazette Number: LGKZNG22-2019-AUG
3)	Applicant: NN N ID NO. 78081405 Association: NC	509083	4)	Applicant Address: P O BOX 684 MTUBATUBA 3935
5)	Existing Licence ID NO. 64113006	e Holder: NP MTHETHWA 518082	6)	Existing Licence Holder Address: P O BOX 419 MTUBATUBA
				3935
7)	Type of applicat	ion: NORMAL TRANSFER	8)	Operating Licence Number: LGKZN0604000182
9)	Vehicle Type: M	OTORCAR	10)	1 X 4 (SEATED) + 0 (STANDING)
11)	Region: UMKHA	NYAKUDE		
12.1	KZPRERC277689	91 - FROM PICK N PAY AT UMTUBATUBA TO DIFFE	RENT DESTINATIO	DNS WITHIN 50KM RADUIS AND RETURN.

	<b>transport</b> Department: Transport Province of KwaZulu-Natal		GAZETTE LGKZNG22-2019-AUG REGION: ALL			
1)	Application Number: APP0114530	2)	Gazette Number: LGKZNG22-2019-AUG			
3)	Applicant: SDB NDIMANDE ID NO. 4701235554085 Association: GINGINDLOVU TAXI ASSOCIATION	4)	Applicant Address: PO BOX 266 GINGINDLOVU 3800			
5)	Existing Licence Holder: NOT APPLICABLE ID NO. NOT APPLICABLE	6)	Existing Licence Holder Address: NOT APPLICABLE			
7)	Type of application: NEW OPERATING LICENCE	8)	Operating Licence Number: LGKZN0703001135			
9)	Vehicle Type: MINIBUS	10)	1 X 21 (SEATED) + 0 (STANDING)			
11)	Region: UTHUNGULU					
12.1	2206WA2100CQ00048955 - GINGINDLOVU TO MANDINI					
	FROM GINGINDLOVU TAXI RANK TAKE RIGHT REACH RIO2 PROCEED PASS AMATIKULU SUGAR MILL UNTIL P24 PROCEED PASS ISITHEBE INDUSTRY PROCEED TURN RIGHT TO GCALEKA, PROCEED TAKE RIGHT UNTIL YOU REACH MANDINI SUNDUMBILI TAXI RANK OFF LOAD AND LOAD THE PASSENGERS DIRECT AND RETURN ALONG THE SAME ROUTE.					
12.2	21005H2100JU10048956 - GINGINDLOVU TO STANGER					
	FROM GINGINDLOVU TAXI RANK R102, TAKE RIGHT OFF RAMP TUGELA RIVER, TAKE GREYTOWN ROAD R74, TAKE RIGHT, RE THE PASSENGERS DIRECT AND RETURN ALONG THE SAME RU	ACH KING SHAKA RO	/IOUTH, MANDINI25, TURN LEFT, TURN RIGHT, RI02, CROSS AD, TURN LEFT REACH STANGER TAXI RANK, OFF LOAD AND LOAD			
12.3	21005H21004R10048957 - GINGINDLOVU TO DURBAN					
	COAST, N3 DURBAN, TURN LEFT REACH DURBAN CITY TAKE M	14 REACH TAKE LEFT, JE, LOAD, TAKE RIGH	TAKE M41 GATEWAY, TURN LEFT, REACH M25 INANDA R102 NORTH ALBERT STREET, PROCEED REACH R02 MNGENI ROAD, KOLLING IT ARGLE ROAD, READ ROAD, M7, M4 NORTH COAST BEACHES N3, JNTIL YOU REACH DURBAN STATION DIRECT AND RETURN.			
12.4	22071T21005B10048960 - GINGINDLOVU TO EMPANGENI					
			RIGHT PROCEED, CROSS UMLALAZI BRIDGE, GO STRAIGHT TO PASSENGERS DIRECT AND RETURN ALONG THE SAME ROUTE.			
12.5	22071T2206Y410048962 - GINGINDLOVU TO MELMOTH					
			HT AND REACH THE RIGHT, TURN REINHOLD STREET, PIET RETIEF XI RANK OFF LOAD AND LOAD THE PASSENGERS DIRECT AND			
12.6	22071T21005H00048963 - GINGINDLOVU TO ESHOWE HOSPITA	L				
	FROM GINGINDLOVU TAXI RANK, TAKE R102 TURN LEFT R66, F ROAD, TURN LEFT REACH ESHOWE HOSPITAL OFF LOAD AND					
12.7	22071T22071T00048964 - GINGINDLOVU TO EMABHOKWENI					
	FROM GINGINDLOVU TAXI RANK, TAKE LEFT TO R102, PROCEE INTO D1656, PROCEED TO EMABHOKWENI OFF LOAD AND LOA		TAKE LEFT TO <b>R</b> 6 PROCEED REACH INCINYANE, TURN RIGHT DIRECT AND RETURN ALONG THE SAME ROUTE.			
12.8	22071T22071T00048965 - GINGINDLOVU TO ENHLANGENYUKE					
	FROM GINGINDLOVU TAXI RANK, TURN LEFT INTO R102, REAC PROCEED PASS INYEZANE RIVER MASUNDWINI PROCEED TUI ENHLANGENYUKE OFFLOAD, AND LOAD THE PASSENGERS DI	RN LEFT TO P240 PRO	DCEED REACH D1553 PROCEED UNTIL YOU REACH D1552 TO			
12.9	22071T22072Z00048966 - GINGINDLOVU TO OBANJENI					
		NI PROCEED REACH	ET, TURN LEFT TO R66 PROCEED REACH T JUNCTION TURN RIGHT P240 PROCEED TURN LEFT REACH D1659 TO OBANJENI OFFLOAD			
12.10	21005H2206XI00048967 - GINGINDLOVU TO SALVESHE					
	FROM GINGINDLOVU TAXI RANK TURN RIGHT TO R102 PROCE RIGHT TO D134 TO SALVESHE OFF LOAD AND LOAD THE PASS					
12.11	21005H2206XI00048968 - GINGINDLOVU TO EMHLUBULWENI					
	FROM GINGINDLOVU TAXI RANK TURN RIGHT R102 PROCEED TO AMATIKULU BRIDGE TURN LEFT REACH P23 GO UP STRAIGHT REACH KWAMHLONGO STOP TURN LEFT REACH 0719 PROCEED REACH A2539 TO EMHLUBULWENI OFF LOAD THE PASSENGERS DIRECT AND RETURN ALONG THE SAME ROUTE.					
12.12		SHININGULULE MBIZ	IBELWE			

	<b>transport</b> Department:         Transport         Province of KwaZulu-Natal	GAZETTE LGKZNG22-2019-AUG REGION: ALL
12.13	21005H22071T00048970 - CONDITIONS 1. PASSENGERS MAY BE PICKED UP OR SET DOWN ONLY AT DESIGNATED T 2. ON THE INBOUND TRIP TO DURBAN, NO PASSENGERS MAY BE PICKED UP TAXI RANKS. 3. ON THE TRIP TO GINGINDLOVU, NO PASSENGERS MAY BE SET DOWN UN 4. ENTRY OR RANKING ON PRIVATE PROPERTY IS NOT PERMITTED WITHOU MUST BE SUPPLIED TO THE BOARD. 5. WITHOUT HAVING ENTERED INTO AN AGREEMENT WITH OTHER OPERATO ACT 220F 2000, THE PICKING UP OR SETTING OF PASSENGERS ON SUCH RO SUPPLIED TO THE BOARD. 6. AT RANKS, WHETHER ON-STREET OR OFF-STREET, ONLY THE TAXIS TH. RANK. EXCESS VEHICLES MUST HOLD ELSEWHERE. 7. RANK PERMIT ISSUED BY THE RESPECTIVE MUNICIPAL AUTHORITIES MUS DESTINATIONS SUCH AS STANGER, DURBAN AND EMPANGENI.	P EN ROUTE FROM ENTERING MI, UNTIL REACHING THE DURBAN STATION TIL REACHING GINGINDLOVU. T THE WRITTEN PERMISSION OF THE LANDLORD, A COPY OF WHICH ORS ON A COMMON ROUTE, AS CONTEMPLATED BY SECTION88(2) (B) OF DUTE IS NOT PERMITTED. A COPY OF SUCH AGREEMENT MUST BE AT CAN BE ACCOMMODATED IN THE DEMARCATED AREA MAY OCCUPY TH
12.14	21005H21005H00048958 - GINGINDLOVU TO ESHOWE FROM GINGINDLOVU TAXI RANK, TAKE LEFT R102, PROCEED TO R66 TAKE K ESHOWE RAILWAY LINE AND TAKE LEFT REACH THE MAIN ROAD TO THE TA ROUTE.	
12.15	2206YH2206Y410048959 - GINGINDLOVU TAXI RANK TO MTUNZINI FROM GINGINDLOVU TAXI RANK, TAKE LEFT R102, TAKE LEFT R66, REACH T OFF LOAD AND LOAD THE PASSENGERS DIRECT AND RETURN ALONG THE :	

1		transport		GAZETTE
2		Department:		
2		Transport		LGKZNG22-2019-AUG
	ANSISTANCE SUCH	Province of KwaZulu-Natal		REGION: ALL
1)	Application Nun	nber: APP0114613	2)	Gazette Number: LGKZNG22-2019-AUG
3)	Applicant: CT S ID NO. 47102101		4)	Applicant Address: P.O. BOX 3644
		ANDINI-SUNDUMBILI AND TUGELA TAXI O.A		SUNDUMBILI
				4491
5)	ID NO. NOT APP	e Holder: NOT APPLICABLE PLICABLE	6)	Existing Licence Holder Address: NOT APPLICABLE
7)		tion: NEW OPERATING LICENCE	8)	Operating Licence Number: 356752
9) 11)	Vehicle Type: M Region: ILEMBE		10)	1 X 13 (SEATED) + 0 (STANDING)
11)		- 18 - MANDINI TO OTHINI		
	FROM MANDENI LEFT TO P459 AI NOTE: TO ALL R	I TAXI RANK TURNS LEFT TO P459, RIGHT TO UNNAI ND THEN TURN RIGHT AND IMMEDIATE LEFT TO MA	NDENI TAXI RANI	L REACHING KHENANA, AND RETURN ON THE UNNAMED ROAD, K. N, THERE IS PICKING AND SETTING DOWN OF PASSENGERS UNTIL
12.2	FROM MANDENI CLINIC .PASS N NOTE: TO ALL R	YONI UNTIL REACHING VUTHA AND RETURN BACK V	NITH P459 TO MAI	ON AN UNNAMED ROAD, TURN RIGHT TO P459 PASS ISITHEBE NDENI TAXI RANK. N, THERE IS PICKING AND SETTING DOWN OF PASSENGERS UNTIL
12.3	FROM MANDENI ROAD LEFT TO I NOTE: TO ALL R	P458 LEFT TO P569 AND RETURN TO MANDENI TAXI	RANK ON THE SA	NAMED ROAD AND REACH INDIAN VILLAGE, RETURN TO UNNAMED AME ROUTE. I, THERE IS PICKING AND SETTING DOWN OF PASSENGERS UNTIL
12.4	FROM MANDENI RIVER AND RET NOTE: TO ALL R	URN TO UNNAMED STREET, TO YELLOW STREET R	IGHTTO GREEN S	LLOW STREET RIGHT TO UNNAMED ROAD PASS UMSUNDUZI STREET, RIGHT TO 1459 INTO MANDENI TAXI RANK. N, THERE IS PICKING AND SETTING DOWN OF PASSENGERS UNTIT
12.5	FROM MANDENI NOTE: TO ALL R			ULELE STORE RIGHT TO P459 AND RIGHT TO MANDENI TAXI RANK. N, THERE IS PICKING AND SETTING DOWN OF PASSENGERS UNTIL
12.6	FROM MANDENI RIGHT TO MALA NOTE: TO'ALL R	NDELA ROAD INTO P459 AND TURN RIGHT TO MANE	DENI TAXI RANK.	UNDA ROAD, LEFT TO NEMBE ROAD, RIGHT TO PHUMULA ROAD, I, THERE IS PICKING AND SETTING DOWN OF PASSENGERS UNTIL
12.7	FROM MANDENI LEFT TO ROAD I ROAD 92, RIGHT NOTE: TO ALL R	R116, LEFT TO, GCUMASHE ROAD, RIGHT TO INTSHE TO EKUTHULENI ROAD. LEFT TO MASAKHANE ROA	E ROAD, RIGHT T AD, LNTO P459 AN	FUNDA ROAD, LEFT TO NEMBE ROAD, LEFT TO MASAKHANE ROAD O MABHENGWANE ROAD, LEFT TO MASAKHANE ROAD, LEFT TO ID RIGHT TO MANDENI TAXI RANK I, THERE IS PICKING AND SETTING DOWN OF PASSENGERS UNTIL
12.8	FROM MANDENI SALVESH ROAD 61, LEFT TO PHU NOTE: TO ALL R	), IEFT TO UMVEMVE, RIGHT TO IMBILA ROAD , LEFT JMULA ROAD AND RETURN ON THE SAME ROUTE T	TO SIYAKHULA FO MANDENI TAXI	AFUNDA STREET, LEFT TO BAMBANANI STREET, RIGHT TO ROAD RIGHT TO ROAD\$7, RIGHT TO NDUMO ROAD, LEFT TO ROAD RANK. N, THERE IS PICKING AND SETTING DOWN OF PASSENGERS UNTIL
12.9	2206WA1205GJ1	0047523 - MANDINI TO STANGER		
		GER TURN RIGHT INTO LINK STREET AND RIGHT A		E1 ABOVE THEN AT AN INTERSECTION OF R102 AND BLYTHEDALE LCOMB STREET THEN LEFT INTO STANGER TAXI RANK. RETURN
12.10	FROM MANDINI	10047487 - MANDINI TAXI RANK TO MELMOTH TAXI R TAXI RANK USE THE OUTWARD ROUTES AS STATEI RIGHT INTO VICTORIA STREET AND THEN TURN LEF	D IN ROUTE2 ABC	OVE THEN ALONG R66/ R34 MELMOTH BECOMING PIET RETIEF H TAXI RANK.
		H TAXI RANK TURN RIGHT INTO VICTORIA STREET A D THE STARTING POINT USING THE SAME FORWARI		ET RETIEF STREET BECOMING R66 PROCEED ALONG
12.11		0047518 - MANDINI TO EMPANGENI		
	NO.P459 BECOM BECOMES GRAM	ING WHITE STREET AT ISITHEBE AND PROCEED AL	LONG AS DETAILE	IO.258 TOWARDS R102 NORTHWARDS OR DRIVE ALONG ROAD ED ABOVE IN ROUTE2 TOWARDS R102,AT EMPANGENI R102 RCLE THEN LEFT AND DRIVE ALONG TANNER ROAD THEN RIGHT NTO A LONG DISTANCE TAXI RANK.
	REVERSE ROUT	Έ.		
		ENI TAXI RANK JOIN TANNER ROAD THEN TURN LEF D ROUTE TO DRIVE BACK TO THE STARTING POINT.		TO FOURTH AVENUE CIRCLE AND PROCEED ALONG 1802, USE THE

		transport		GAZETTE
235		Department:		-
		Transport		LGKZNG22-2019-AUG
	And South State	Province of KwaZulu-Natal		REGION: ALL
12.12	FROM MANDINI TURN LEFT INTO BLYTHEDALE BI LEFT INTO M4, T ROAD. PROCEE SMITH STREET	D ROAD NO.258 THEN PROCEED ONTO AN ( EACH DRIVE ALONG R74 AND THEN JOIN IN' THEN PROCEED TOWARDS THE CITY CENTI D ALONG AND TURN RIGHT INTO LEOPOLD	D ROAD FROM THE RANK THEN TURN RIGHT DN RAMP TO RI02, TURN LEFT SOUTHWARD TO N2 FREEWAY. PROCEED ALONG N2 FREE RE ALONG M4 AND TURN RIGHT INTO M17W. STREET THEN LEFT MARKET ROAD AND TH	INTO ROAD NO.F459, DRIVE ALONG THEN S ALONG R102.AT STANGER TURN LEFT INTO WAY AND TURN LEFT AT UMHLANGA INTO M41 ARGYLE ROAD THEN LEFT INTO R102 UMGENI IEN JOIN WILLIAMS ROAD. TURN RIGHT INTO D ALBERT STREET AND PARK ON THE RIGHT
	CLOETE JUNCT	TAXI RANK PROCEED AS STATED ABOVE IN ION TURN LEFT INTO N3 TOWARDS EAST TH	HEN JOIN OLD DUTCH ROAD BECOMING ALI A STATION THEN PROCEED ALONG WILLIAM	T INTO N2 FREEWAY DRIVE ALONG AND AT E.B. CE STREET THEN RIGHT INTO MARKET ROAD S ROAD AND TURN RIGHT INTO SMIT STREET
	PROCEED STRA ROAD THEN PRO	R'S CENTRE TAXI RANK EITHER RIGHT INTO NGHT INTO N3 FREEWAY AND DRIVE BACK OCEED AS STATED IN THE FORWARD ROU	NARDS USING THE SAME FORWARD ROUTE TE ABOVE.	STREET AND JOIN CANONGATE ROAD THEN AS STATED ABOVE OR DRIVE ALONG UMGENI
12.13	FROM MANDINI ALONG N2 FREE	E WAY. DRIVE ALONG N2 AND AFTER PASSIN O RIVERVIEW ROAD AND THEN RIGHT INTO	ENTIONED IN ROUTE 2 ABOVE THEN ALONG NG KWAMSANE TOWNSHIP TURN RIGHT INT	ROAD NO. 258 TURN LEFT AND PROCEED O ROAD NO. 237/ R618 PROCEED ALONG THEN /ITUBATUBA ROAD THEN PROCEED STRAIGHT
	RETURN ROUTE FROM MTUBATU	JBA TAXI RANK DRIVE ALONG INKOSI MTUB	ATUBA ROAD THE TURN LEFT INTO INYATH	I ROAD AND THEN DRIVE BACKWARDS USING
12.14	2206WA2206W90	00047517 - MANDINI TAXI RANK TO NONGON	МА	
	BECOMING KING		AS STATED IN ROUTE2 ABOVE THEN ALONG IANGES BACK TO R66 AFTER PASSING ULUN LEFT INTO NONGOMA TAXI RANK.	
	REVERSE ROUT	Ē.		
	FROM NONGOM	IA TAXI RANK TURN RIGHT INTO R66 THEN F	PROCEED STRAIGHT TO THE STARTING POIL	NT USING THE SAME FORWARD ROUTE.
12.15	2206WA22071T1	0047514 - MANDINI TO ESHOWE		
	ALSO CHANGES	S INTO ROAD NO.P265, PROCEED ALONG AN	) BECOMING WHITE STREET AT ISITHEBE WI ND TURN LEFT AND JOIN R102.TURN LEFT AN COMING JOHN ROSS HIGHWAY THEN RIGHT OWE TAXI RANK.	ND
		TAXI RANK TURN RIGHT INTO ROAD NO.459	9 TURN LEFT INTO ROAD NO. 258 PROCEED AS STATED ABOVE TO THE FINAL DESTINAT	FION.
	AND PROCEED	ROAD NO.258 AND TURN LEFT INTO N2 FREE ALONG R66 THEN LEFT TURN INTO KANGEL	E WAY THEN LEFT INTO R66 ESHOWE DIREC LA ROAD AND LEFT TURN IN TO MANGOSUTI RIGHT INTO A ROAD WHICH LEADS TO ESHO	HU
	BACKWARDS US	TAXI RANK TURN LEFT INTO MAIN ROAD TI SING THE SAME FORWARD ROUTE OR FRO	HEN RIGHT INTO JOHN ROSS HIGHWAY BEC M JOHN ROSS HIGHWAY PROCEED INTO OS LA ROAD THEN RIGHT INTO R66 AND DRIVE I	BORNE ROAD, THEN RIGHT INTO
12.16	FROM MANDINI	0047527 - MANDINI TAXI RANK TO MKUZE T. TAXI RANK MAKE USE OF OUTWARDS ROU 30VE AND ARRIVE AT MKUZE TAXI RANK.		THEN ALONG R102 PROCEED ALONG AS STATED
12.17	FROM MANDINI			86/ R34 BECOMING R66 WHICH CHANGES INTO ULUNDI TAXI RANK.
			GOGO STREET THEN LEFT INTO KING DINIZ	ULU HIGHWAY BECOMING F66 THEN DRIVE
12.18	FROM MANDINI			T INTO <b>R</b> 02 (N2), TURN RIGHT USING TANNER E SAME ROUTE
12.19	FROM MANDINI	TAXI RANK DRIVE ALONG AS DETAILED IN F	SITHEBE, SUNDUMBILI TO ISITHEBE INDUSTI ROUTE2 ABOVE THEN AT ISITHEBE TURN LE H AS YELLOW STREET , BROWN STREET, OF	FT INTO BLUE STREET THEN GO ALONG GREEN
	RETURN ROUTE FROM AGREED SAME FORWAR	UPON PICK-UP POINTS IN ISITHEBE INDUST	TRIAL AREA DRIVE ALONG ALL MAIN STREE	TS BACK TO THE STARTING POINT USING THE
12.20	KZNNRCBC601N	NS110596 - MANDENI TO REDHILL		
			JANE ROAD, RIGHT TO MAFUNDA ROAD, LE O NEMBE ROAD, INTO P459, RIGHT TO MANE	

		<b>transport</b> Department: Transport Province of KwaZulu-Natal		GAZETTE LGKZNG22-2019-AUG REGION: ALL
1)	Application Nur	nber: APP0114689	2)	Gazette Number: LGKZNG22-2019-AUG
3)	Applicant: GT M ID NO. 6012080	ΝΥΑΚΑ	4)	Applicant Address: 187842 SANELE MHLONGO STREET INANDA DURBAN 4310
5)	Existing Licenc ID NO. 58072053	e Holder: S S MNYAKA 309084	6)	Existing Licence Holder Address: 187842 INANDA INANDA DURBAN 4360
7)	Type of applicat	ion: DECEASED TRANSFER	8)	Operating Licence Number: LGKZN1403000134
9)	Vehicle Type: M	NIBUS	10)	1 X 15 (SEATED) + 0 (STANDING)
11)	Region: GREAT	ER NORTH		
12.1	CONGO TO DUF FROM THE STAI TURNING RIGHT TURN LEFT INTO AND PROCEED TO C ALTERNATIVEL UMGENI ROAD, STREET, LEFT II SOLDIER'S WAY AVENUE, INTO O STREET, LEFT II	RTING POINT AT EMSTHEBHENI TAXI RANK ON M25/N INTO UN-NAMED ROAD AND PROCEED TO CONGO D MR93, ALONG MR93, INTO KWAMASHU HIGHWAY ( TO SOLDIER'S WAY TAXI RANK), OR (RIGHT INTO LE NET AND AND TAXI RANK), ( (LEFT INTO ARGYLE ROAD, RIGHT INTO BRICKHILL VTO ORDNANCE ROAD, LEFT INTO SOLDIER'S WAY, TAXI RANK), SOLDIER'S WAY, RIGHT INTO QUEEN S EENTENARY ROAD AND PROCEED TO CENTENARY VTO LEOPOLD SREET, RIGHT INTO WARWICK AVENUE, RIG	VIR93, ALONG MR AND RETURN AL M25), INTO NORT OPOLD STREET, ROAD, INTO POII RIGHT INTO QUI STREET, INTO RU ROAD TAXI RANH UE, INTO CENTE	93 AROUND THE CIRCLE, TURNING RIGHT INTO M27, ALONG M27, ONG THE SAME ROUTE TURNING LEFT INTO M27, ALONG M27, 'H COAST ROAD (R12), INTO UMGENI ROAD,-(INTO SOLDIER'S WAY RIGHT INTO WARWICK AVENUE, INTO CENTENARY ROAD, AND NT ROAD, RIGHT INTO BAY TERRACE, RIGHT INTO STANGER EEN STREET, RIGHT INTO BAY TERRACE, RIGHT INTO STANGER SEL STREET, RIGHT INTO FIELD STREET AND PROCEED TO SSEL STREET, LEFT INTO LEOPOLD STREET, RIGHT INTO WARWICI (SOLDIER'S WAY, RIGHT INTO PINE STREET, INTO RUSSEL NARY ROAD AND PROCEED TO CENTENARY ROAD TAXI RANK. STREET, RIGHT INTO SOLDIER'S WAY AND PROCEED TO SOLDIER'S
12.2	NAMIBIA TO DU FROM THE STAI POLICE STATIO ROAD TO NAMIE NEWLANDS EXF OFF-RAMP, COM	RTING POINT AT EMTSHEBHENI TAXI RANK ON M25/M N, ALONG NEWLANDS EXPRESS WAY, TURNING INT IIA, CONTINUE ALONG AN UN-NAMED ROAD, TURN I RESS WAY, INTO MR93, ALONG MR93, INTO KWAMA	MR93, ALONG MR O #6 TREE ROAL RIGHT INTO F16 T SHU HIGHWAY (I	293 AROUND THE CIRCLE, PROCEED STRAIGHT PASSING INANDA ), ALONG F16 TREE ROAD, TURNING LEFT INTO AN UN-NAMED IREE ROAD, RIGHT INTO NEWLANDS EXPRESS WAY, ALONG W25), ALONG M25, TURN RIGHT INTO N2, ALONG N2, LEFT INTO M21 IGENI ROAD), LEFT INTO M19, INTO UMGENI ROAD (R102), ALONG
12.3	INANDA GLEBE/ TRAFFIC CIRCLI DRIVE, ALONG INTO ITHENDE I	E, INTO NEWLANDS EXPRESS WAY (P138), PASSING BHEKUZULU DRIVE, TURN LEFT INTO A ROAD LEAD DRIVE PASSING THE FIRST LEFT, TURNING LEFT JUS	INANDA POLICE ING TO NAMIBIA ST BEFORE ETHE	II TAXI RANK ON M25/MR93, ALONG THE M25, PASSING THE STATION-(INTO EMASTEBHISINI OR TURN LEFT INTO BHEKUZULU AND RETURN TURNING TO BHEKUZULU DRIVE OR TURNING LEFT EMBENI BUTCHERY, ALONG THIS ROAD UNTIL THE T-JUNCTION ID PROCEED TO TAXI RANK IN EMTSHEBHENI ON M25/MR93.
12.4	FROM EMTSHEE	0049217 - EMTSHEBHENI TO UMHLANGA ROCKS : HENI TAXI RANK ON M25/MR93, ALONG MR93, INTO FF-RAMP TO THE M41, RIGHT INTO THE M41, ALONC XKS DRIVE, INTO LIGHTHOUSE ROAD, LEFT INTO TA	G THE M41, LEFT	SHWAY (M25), ALONG THE M25, LEFT INTO THE N2, ALONG THE N2, INTO AN OFF-RAMP TO UMHLANGA ROCKS DRIVE, LEFT INTO AN APPROVED TAXI RANK ON TANAGER WAY.
12.5	FROM ANY OF T INTO MR93, ALC ALONG THE N3, RIGHT INTO SOI RETURN ROUTE 4.1. FROM CENT REVERSE. 4.2. FROM SOLE IN 4.1 5. FROM ANY OI INTO MR93, ALC (1.4) OR (1.5) AB	INTO OLD DUTCH ROAD ? (LEFT INTO CENTENARY DIERS WAY AND PROCEED TO SOLDIERS WAY TA) S: ENARY ROAD TAXI RANK RETURN TO WESTERN FF IERS WAY TAXI RANK INTO PINE STREET AND PRO THE ABOVE STARTING POINTS TO DURBAN : VIA N NG THE MR93, INTO KWAMASHU HIGHWAY (M25), AI OVE.	3 M25 TURN RIGH ROAD AND PRO (I RANK AND RET REEWAY, NB AND CEED TO THE WI IORTH COAST R(	RETURN TO STARTING POINT ALONG THE SAME ROUTE IN ESTERN FREEWAY (13) AND RETURN TO THE STARTING POINT AS
12.6	FROM EMTSHEE LEFT INTO AN C UMHLANGA ROU RETURN ROUTE UMHLANGA ROU FROM AN APPR UMHLANGA ROU ALTERNATE 1 RIGHT INTO THH (M25), RIGHT IN ALTERNATE 2 UMHLANGA ROU INTO MR93 AND RESTRICTION NO SETTING DO ONLY ON FORW	FF-RAMP TO THE M41, RIGHT INTO THE M41, ALONC XKS DRIVE, INTO LIGHTHOUSE ROAD, LEFT INTO TA E XKS TO EMTSHEBHENI DVED TAXI RANK IN TANAGER WAY, ALONG TANAG XKS DRIVE, CON-RAMP TO THE M41, ALONG THE M41, LEFT INTO TO KWAMASHU HIGHWAY, ALONG M25, INTO MR93, / XKS DRIVE, RIGHT INTO BLACKBURN ROAD, RIGHT PROCEED TO EMTSHEBHENI TAXI RANK ON M25/MI WN OF PASSENGERS ON UMHLANGA ROCKS DRIVI ARD LEG.	3 THE M41, LEFT INAGER WAY TO ER WAY, RIGHT I O THE N2, ALONG AND PROCEED TO INTO NORTH CO, R93. E AND BLACKBUI	NTO LAGOON DRIVE, RIGHT INTO LIGHTHOUSE ROAD, INTO
12.7	FROM EMTSHEE	RIGHT BEFORE DEPART, PROCEED ALONG THE N	RIGHT INTO KW/	AMSHAYAZAFE (OLD CASSIM STORE), PROCEED ALONG THAT ND RETURN TURNING RIGHT INTO N25 AND PROCEED AS IN (1.4)

K.	194			
M		transport		GAZETTE
Sh		Department: Transport		LGKZNG22-2019-AUG
	Source SAME	Province of KwaZulu-Nata	I	REGION: ALL
12.8	2206042100480	0049221 - PUTCO DEPOT TO DURBAN		
12.0	PUTCO DEPORT TURN LEFT INTO GROUND, CONT	SPORTS GROUND/SAWOTIFROM: EM	TSHEBHENI TAXI RANK ON №5/MR93, ALONG M2: NG TO THE OLD PUTCO DEPORT, ALONG THIS R( -JUNCTION TURN RIGHT PROCEEDING UNTIL TH TURN LEFT INTO №5.	OAD TURNING LEFT JUST AFTER THE SPORTS
12.9	FROM EMTSHEE AMATIKWE(SS), ALONG N2, LEFT	AND RETURN ALONG M27, TURN LEFT	NG MR93, AROUND THE CIRCLE, PROCEED TURN INTO MR93, ALONG MR93, INTO KWAMASHU HIG , LEFT INT INTO INANDA ROAD, ALONG INANDA R	HWAY (M25), ALONG M25, RIGHT INTO N2,
12.10	2206OA21004R0	0049210 - NYONI THWELENYE TO DUR	BAN	
	ALONG ALONG F HIGHWAY(M25), SEA COW LAKE	ROAD TO NYONI THWELENYE, AND RE ALONG M25, RIGHT INTO THE N2, LEF ROAD, RIGHT INTO NORTH COAST RC	UND THE CIRCLE, TURNING RIGHT INTO M27, ALC ETURN TO M27, ALONG M27, LEFT INTO MR93, ALO T INTO INANDA ROAD(M21) OFF-RAMP, LEFT INTO IAD, INTO UMGENI ROAD AND CONTINUE AS PER	NG MR93, INTO MR936, INTO KWAMASHU INANDA ROAD, ALONG INANDA ROAD, INTO
12.11			VIA EMACHOBENI (INANDA) / GWALA'S HOUSE	
	POLICE STATION		ANK ON M25/MR93, ALONG MR93,AROUND THE CI DI38), ALONG NEWLANDS EXPRESS WAY, TURNIN	
	RETURN.			
	RETURN ALONG INTO M25 OFF-R COAST ROAD O	NEWLANDS EXPRESS WAY, INTO MR AMP, (LEFT INTO M21 (INANDA ROAD),	ANDS EXPRESS WAY, PROCEED ALONG NEWLAN 33, ALONG MR93, INTO KWAMASHU HIGHWAY (M2' ALONG M21, INTO SEA COW LAKE ROAD, RIGHT 'URN LEFT INTO M19 (UMGENI ROAD) INTO UMGEI	5), ALONG M25, RIGHT INTO N2, ALONG N2,LEFT INTO NORTH COAST ROAD, RIGHT INTO NORTH
12.12	2206OA21004R0	0049214 - NGONGWENI TO DURBAN		
	P138, TURING R CONTINUE ALON OFFICE BUILDIN	IGHT AFTER PASSING EMASTEBHENI, NG THE ROAD TURNING RIGHT INTO C G AND CONTINUE PASSING ZIMELENI	3, ALONG MR93 PASSING THE TRAFFIC CIRCLE IN CONTINUE ALONG THE ROADP138, TURNING RIG DID MACHOBENI ROAD, ALONG OLD MACHOBENI STORE CONTINUE PASSING VUSUKUKHANYA PF PROCEED TO EMTSHEBHENI TAXI RANK ON M25	HT AFTER PASSING EMASTEBHÌSINI, ROAD, TURN LEFT NEAR THE OLD POST RIMARY SCHOOL. AT THE T-JUNCTION WITH 127
12.13	2206LS2206OA0	0049231 - RETURN ROUTES: DURBAN	TO INANDA (EMTSHEBHENI TAXI RANK)	
		HWAY (M25), INTO MR93 AND PROCEE	ELD STREET, INTO ALBERT STREET, INTO UMGEN ED TO EMTSHEBHENI TAXI RANK AND TO ANY OF	
	OR			
			STREET, INTO CANNONGATE ROAD INTO THE N3, . 5), ALONG THE M25AND PROCEED AS IN (1.4.) ABO	
12.14	2206LS2206OA0	0049232 - FROM CENTENARY ROAD TA	AXI RANK.	
			T, LEFT INTO ALBERT STREET INTO UMGENI ROAI NI TAXI RANK AND TO ANY OF THE STARTING PO	
	OR			
			RIGHT INTO LEOPOLD STREET, INTO CANONGATE MASHU HIGHWAY (M25), ALONG THE M25 AND PR	
12.15	FROM ANY OF T ALONG M25,INT	O NORTH COAST ROAD, INTO UMGEN	BAN:VIA NORTH COAST ROAD:INTO MR3,ALONG ROAD AND CONTINUE AS PER (1.4)OR(1.5).	THE MR93, INTO KWAMASUH HIGHWAY (M25)
12.16	2206OA21004R0	0049208 - 1. MTSEBHENI TO DURBAN \	/IA EKUKHANYENI.	
	ALONG M27 ANE ALONG M25, RIG ROAD, RIGHT IN ROUTE.	BHENI TAXI RANK(DESPATCHING POIN PROCEED INTO EKUKHANYENI, RETI SHT INTO N2, ALONG THE N2, TURNING TO NORTH COAST ROAD, INTO UMGE	T)ONI25/MR93, ALONG MR93, AROUND THA CIRC JRN ALONG M27, TURNING LEFT INTO MR93, ALOI 5 LEFT AT THE OFF-RAMP TO M21(INANDA ROAD), NI ROAD AND CONTINUE AS PER(1.4) OR (1.5)BEL	NG MR93, INTO KWAMASHU HIGHWAY(M25), LEFT INTO INANDA ROAD, INTO SEA COW LAKE
12.17	2206OA2206LS0	0049211 - 1.4 MTSHEBHENI TO DURBA	N VIA NGOQOKAZI.	
	LEFT INTO MR93 ROAD)OFF-RAM	RTING POINT AT EMTSHEBHENI TAXI F 8/M25, ALONG M25, INTO KWA-MASHU P, LEFT INTO M21, INTO SEA COW LAK	RANK ON MR25/MR93,ALONG MR93 AROUND THE C HIGHWAY(M25), TURN RIGHT INTO N2, ALONG THI E ROAD, RIGHT INTO NORTH COAST ROAD, INTO RIGHT INTO WARWICK AVENUE, INTO CENTENARY	E N2, TURN LEFT INTO THE M21 (INANDA SOLDIER'S WAY AND PROCEED TO SOLDIER'S

1		transport			GAZETTE
2		Department:			
		Transport			
	ALASSINGUE SAUE	Province of KwaZulu-Natal			REGION: ALL
1)	Application Nur	nber: APP0114694	2)	Gazette	Number: LGKZNG22-2019-AUG
3)	Applicant: GT N ID NO. 60120805 Association: IN/		4)		t Address: ANALE MHLONGO STREET
5)	Existing Licence ID NO. 58072053	e Holder: S S MNYAKA 009084	6)		
7)	Type of applicat	ion: DECEASED TRANSFER	8)		g Licence Number: LGKZN1403000131
9)	Vehicle Type: M	INIBUS	10)	1 X 15 (S	EATED) + 0 (STANDING)
11)	Region: GREAT				
12.1	CONGO TO DUR FROM THE STAF TURNING RIGHT TURN LEFT INTO AND PROCEED PROCEED TO C ALTERNATIVEL UMGENI ROAD,- STREET, LEFT II SOLDIER'S WAY AVENUE, INTO C STREET, LEFT II	TING POINT AT EMSTHEBHENI TAXI RANK ( TINTO UN-NAMED ROAD AND PROCEED TO ' D MR93, ALONG MR93, INTO KWAMASHU HIG TO SOLDIER'S WAY TAXI RANK), OR (RIGHT ENTENARY ROAD TAXI RANK), OR (RIGHT (/ (LEFT INTO ARGYLE ROAD, RIGHT INTO BRI YTO ORDNANCE ROAD, LEFT INTO SOLDIER TAXI RANK), SOLDIER'S WAY, RIGHT INTO Q ZENTENARY ROAD AND PROCEED TO CENTI VTO LEOPOLD SREET, RIGHT INTO WARWICK AVEI	DN N25/MR93, ALONG N CONGO AND RETURN HWAY (M25), INTO NOI INTO LEOPOLD STREE CKHILL ROAD, INTO PO 'S WAY, RIGHT INTO Q UEEN STREET, INTO F ENARY ROAD TAXI RA K AVENUE, INTO CENT	ALONG THE S RTH COAST R T, RIGHT INT DINT ROAD, R UEEN STREE USSEL STRE WK. SOLDIER' ENARY ROAL	D THE CIRCLE, TURNING RIGHT INTO M27, ALONG M27, AME ROUTE TURNING LEFT INTO M27, ALONG M27, OAD (R12), INTO UMGENI ROAD,-(INTO SOLDIER'S WAY O WARWICK AVENUE, INTO CENTENARY ROAD, AND IGHT INTO BAY TERRACE, RIGHT INTO STANGER T, RIGHT INTO FIELD STREET AND PROCEED TO ET, LEFT INTO LEOPOLD STREET, RIGHT INTO WARWICI S WAY, RIGHT INTO PINE STREET, INTO RUSSEL O AND PROCEED TO CENTENARY ROAD TAXI RANK. GHT INTO SOLDIER'S WAY AND PROCEED TO SOLDIER'S
12.2	NAMIBIA TO DUI FROM THE STAF POLICE STATIO ROAD TO NAMIE NEWLANDS EXF OFF-RAMP, CON UMGENI ROAD	RTING POINT AT EMTSHEBHENI TAXI RANK ( N, ALONG NEWLANDS EXPRESS WAY, TURN BIA, CONTINUE ALONG AN UN-NAMED ROAD RESS WAY, INTO MR03, ALONG MR03, INTO ITINUE ALONG THE OFF-RAMP TO THE INTE AND CONTINUE AS PER (1.4) OR (1.5) ABOVE	DN M25/MR93, ALONG N ING INTO 116 TREE RO , TURN RIGHT INTO 116 KWAMASHU HIGHWAY RSECTION WITH M19 (I	AD, ALONG F TREE ROAD (M25), ALONO	D THE CIRCLE, PROCEED STRAIGHT PASSING INANDA 16 TREE ROAD, TURNING LEFT INTO AN UN-NAMED , RIGHT INTO NEWLANDS EXPRESS WAY, ALONG 6 M25, TURN RIGHT INTO N2, ALONG N2, LEFT INTO M21 )), LEFT INTO M19, INTO UMGENI ROAD (R102), ALONG
12.3	INANDA GLEBE/ TRAFFIC CIRCLI DRIVE, ALONG INTO ITHENDE I	E, INTO NEWLANDS EXPRESS WAY (P138), P/ BHEKUZULU DRIVE, TURN LEFT INTO A ROA DRIVE PASSING THE FIRST LEFT, TURNING L	ASSING INANDA POLIC ID LEADING TO NAMIBI .EFT JUST BEFORE ET	E STATION-(I A AND RETUR HEMBENI BUT	K ON M25/MR93, ALONG THE M25, PASSING THE NTO EMASTEBHISINI OR TURN LEFT INTO BHEKUZULU RN TURNING TO BHEKUZULU DRIVE OR TURNING LEFT ICHERY, ALONG THIS ROAD UNTIL THE T-JUNCTION D TO TAXI RANK IN EMTSHEBHENI ON M25/MR93.
12.4	FROM EMTSHEE	0049217 - EMTSHEBHENI TO UMHLANGA RO HENI TAXI RANK ON M25/MR93, ALONG MR9 FF-RAMP TO THE M41, RIGHT INTO THE M41 CKS DRIVE, INTO LIGHTHOUSE ROAD, LEFT	3, INTO KWAMASHU H , ALONG THE M41, LEF	t into an of	), ALONG THE M25, LEFT INTO THE N2, ALONG THE N2, F-RAMP TO UMHLANGA ROCKS DRIVE, LEFT INTO VED TAXI RANK ON TANAGER WAY.
12.5	FROM ANY OF T INTO MR93, ALC ALONG THE N3, RIGHT INTO SOI RETURN ROUTE 4.1. FROM CENT REVERSE. 4.2. FROM SOLD IN 4.1 5. FROM ANY OF	INTO OLD DUTCH ROAD ? (LEFT INTO ĊENŤ LDIERS WAY AND PROCEED TO SOLDIERS V S: ENARY ROAD TAXI RANK RETURN TO WEST IERS WAY TAXI RANK INTO PINE STREET AN THE ABOVE STARTING POINTS TO DURBAN NG THE MR93, INTO KWAMASHU HIGHWAY (	, ALONG M25 TURN RI ENARY ROAD AND PR VAY TAXI RANK AND R "ERN FREEWAY, M AN ND PROCEED TO THE ' N : VIA NORTH COAST	DCEED TO CE ETURN AS FC D RETURN TO WESTERN FR ROAD:	E N2, ALONG THE N2, LEFT INTO THE N3 ON RAMP, ENTENARY ROAD TAXI RANK) OR (INTO ALICE STREET, ILLOWS: D STARTING POINT ALONG THE SAME ROUTE IN EEWAY (N3) AND RETURN TO THE STARTING POINT AS AST ROAD, INTO UMGENI ROAD AND CONTINUE AS PER
12.6	FROM EMTSHEE LEFT INTO AN C UMHLANGA ROO RETURN ROUTE UMHLANGA ROO FROM AN APPR UMHLANGA ROO ALTERNATE 1 RIGHT INTO THH (M25), RIGHT INT ALTERNATE 2 UMHLANGA ROO INTO MR93 AND RESTRICTION NO SETTING DC ONLY ON FORW	FF-RAMP TO THE M41, RIGHT INTO THE M41 CKS DRIVE, INTO LIGHTHOUSE ROAD, LEFT E SKS TO EMTSHEBHENI OVED TAXI RANK IN TANAGER WAY, ALONG CKS DRIVE, E ON-RAMP TO THE M41, ALONG THE M41, LE TO KWAMASHU HIGHWAY, ALONG M25, INTO CKS DRIVE, RIGHT INTO BLACKBURN ROAD, PROCEED TO EMTSHEBHENI TAXI RANK ON WN OF PASSENGERS ON UMHLANGA ROCK	, ALONG THE M41, LEF INTO TANAGER WAY, RIGH EFT INTO THE N2, ALO MR93, AND PROCEED RIGHT INTO NORTH C M25/MR93. S DRIVE AND BLACKB	T INTO AÑ OF O THE APPRO I INTO LAGOO NG THE N2, LE TO EMTSHEE OAST ROAD,	ON DRIVE, RIGHT INTO LIGHTHOUSE ROAD, INTO
	FROM EMTSHEE	BHENI TAXI RANK ON M25/MR93, ALONG M25 BRIGHT BEFORE DEPART, PROCEED ALONG	5, TURN RIGHT INTO K		AFE (OLD CASSIM STORE), PROCEED ALONG THAT I TURNING RIGHT INTO N25 AND PROCEED AS IN (1.4)

		transport		0 A 75775
M		transport		GAZETTE
Sh		Department: Transport		LGKZNG22-2019-AUG
	BURLINE SAUE	Province of KwaZulu-Nata	al	REGION: ALL
12.8	PUTCO DEPORT TURN LEFT INTO GROUND, CONT	O A ROAD OPPOSITE THE ROAD LEAD	MTSHEBHENI TAXI RANK ON M25/MR93, ALONG M DING TO THE OLD PUTCO DEPORT, ALONG THIS I T-JUNCTION TURN RIGHT PROCEEDING UNTIL T	
12.9	FROM EMTSHEE AMATIKWE(SS), ALONG N2, LEFT NORTH COAST I	AND RETURN ALONG M27, TURN LEF F INTO INANDA ROAD (M21) OFF-RAMI ROAD, INTO UMGENI ROAD.	DNG MR93, AROUND THE CIRCLE, PROCEED TUR T INTO MR93, ALONG MR93, INTO KWAMASHU HI P, LEFT INT INTO INANDA ROAD, ALONG INANDA	GHWAY (M25), ALONG M25, RIGHT INTO N2,
12.10		0049210 - NYONI THWELENYE TO DUI		
	ALONG ALONG I HIGHWAY(M25), SEA COW LAKE	ROAD TO NYONI THWELENYE, AND R ALONG M25, RIGHT INTO THE N2, LEF ROAD, RIGHT INTO NORTH COAST R	ETURN TO M27, ALONG M27, LEFT INTO MR93, AL T INTO INANDA ROAD(M21) OFF-RAMP, LEFT INT OAD, INTO UMGENI ROAD AND CONTINUE AS PE	O INANDA ROAD, ALONG INANDA ROAD, INTO
12.11			I VIA EMACHOBENI (INANDA) / GWALA'S HOUSE	
	POLICE STATIOI PASSING (ETHE		RANK ON 1&5/MR93, ALONG MR93,AROUND THE (D138), ALONG NEWLANDS EXPRESS WAY, TURN	
	RETURN.			
	RETURN ALONG INTO M25 OFF-R COAST ROAD O	S NEWLANDS EXPRESS WAY, INTO ME AMP, (LEFT INTO M21 (INANDA ROAD		125), ALONG M25, RIGHT INTO N2, ALONG N2,LEFT T INTO NORTH COAST ROAD, RIGHT INTO NORTH
12.12	2206OA21004R0	0049214 - NGONGWENI TO DURBAN		
	P138, TURING R CONTINUE ALON OFFICE BUILDIN	IGHT AFTER PASSING EMASTEBHENI NG THE ROAD TURNING RIGHT INTO ( IG AND CONTINUE PASSING ZIMELEN	03, ALONG MR93 PASSING THE TRAFFIC CIRCLE I I, CONTINUE ALONG THE ROADP138, TURNING RI OLD MACHOBENI ROAD, ALONG OLD MACHOBEN II STORE CONTINUE PASSING VUSUKUKHANYA F D PROCEED TO EMTSHEBHENI TAXI RANK ON M	GHT AFTER PASSING EMASTEBHÌSINI, NI ROAD, TURN LEFT NEAR THE OLD POST PRIMARY SCHOOL. AT THE T-JUNCTION WITH 127
12.13	2206LS2206OA0	0049231 - RETURN ROUTES: DURBAN	I TO INANDA (EMTSHEBHENI TAXI RANK)	
		HWAY (M25), INTO MR93 AND PROCE	IELD STREET, INTO ALBERT STREET, INTO UMGE ED TO EMTSHEBHENI TAXI RANK AND TO ANY C	ENI ROAD (R02) INTO NORTH COAST ROAD, INTO OF THE STARTING POINTS MENTIONED IN THE
	OR			
			STREET, INTO CANNONGATE ROAD INTO THE N 25), ALONG THE M25AND PROCEED AS IN (1.4.) A	
12.14	2206LS2206OA0	0049232 - FROM CENTENARY ROAD T	AXI RANK.	
				AD, INTO NORTH COAST ROAD, INTO KWAMASHU OINTS MENTIONED ON THE FORWARD JOURNEY
	OR			
			RIGHT INTO LEOPOLD STREET, INTO CANONGA AMASHU HIGHWAY (M25), ALONG THE M25 AND F	
12.15	FROM ANY OF T ALONG M25,INT	O NORTH COAST ROAD, INTO UMGEN	RBAN:VIA NORTH COAST ROAD:INTO MR03,ALON NI ROAD AND CONTINUE AS PER (1.4)OR(1.5).	G THE MR93, INTO KWAMASUH HIGHWAY (M25)
12.16	2206OA21004R0	0049208 - 1. MTSEBHENI TO DURBAN	VIA EKUKHANYENI.	
	ALONG M27 ANE ALONG M25, RIG ROAD, RIGHT IN ROUTE.	3HENI TAXI RANK(DESPATCHING POI ) PROCEED INTO EKUKHANYENI, RET SHT INTO N2, ALONG THE N2, TURNIN ITO NORTH COAST ROAD, INTO UMGE	ENI ROAD AND CONTINUE AS PER(1.4) OR (1.5)BE	ONG MR93, INTO KWAMASHU HIGHWAY(M25), ), LEFT INTO INANDA ROAD, INTO SEA COW LAKE
12.17	2206OA2206LS0	0049211 - 1.4 MTSHEBHENI TO DURBA	AN VIA NGOQOKAZI.	
	LEFT INTO MR93 ROAD)OFF-RAM	RTING POINT AT EMTSHEBHENI TAXI 8/M25, ALONG M25, INTO KWA-MASHU P, LEFT INTO M21, INTO SEA COW LAI	J HIGHWAY (M25), TURN RIGHT INTO N2, ALONG T	O SOLDIER'S WAY AND PROCEED TO SOLDIER'S

		transport		GAZETTE
9		Department: Transport		LGKZNG22-2019-AUG
	ANNOUNCE SUME	Province of KwaZulu-Natal		REGION: ALL
1)	Application Num	nber: APP0114697	2)	Gazette Number: LGKZNG22-2019-AUG
3)	Applicant: GT M ID NO. 60120808 Association: IN/		4)	Applicant Address: 187842 SANALE MHLONGO STREET INANDA DURBAN 4310
5)	Existing Licence ID NO. 58072053	e Holder: S S MNYAKA 309084	6)	Existing Licence Holder Address: 187842 INANDA INANDA DURBAN 4360
7)	Type of applicat	ion: DECEASED TRANSFER	8)	Operating Licence Number: LGKZN1403000132
9)	Vehicle Type: M		10)	1 X 15 (SEATED) + 0 (STANDING)
11) 12.1	Region: GREAT	ER NORTH 0049212 - 1.5 EMTSHEBHENI TO DURBAN VIA CONG		
	CONGO TO DUR FROM THE STAF TURNING RIGHT TURN LEFT INTO AND PROCEED TO C ALTERNATIVEL UMGENI ROAD,- STREET, LEFT II SOLDIER'S WAY AVENUE, INTO C STREET, LEFT II	BAN RTING POINT AT EMSTHEBHENI TAXI RANK ON M25/N INTO UN-NAMED ROAD AND PROCEED TO CONGO MR93, ALONG MR93, INTO KWAMASHU HIGHWAY ( TO SOLDIER'S WAY TAXI RANK), OR (RIGHT INTO LE ENTENARY ROAD TAXI RANK). ( LEFT INTO ARGYLE ROAD, RIGHT INTO BRICKHILL YTO ORDNANCE ROAD, LEFT INTO SOLDIER'S WAY, TAXI RANK).SOLDIER'S WAY, RIGHT INTO QUEEN S ZENTENARY ROAD AND PROCEED TO CENTENARY I YTO LEOPOLD SREET, RIGHT INTO WARWICK AVENUE, RIC	VIR93, ALONG MR AND RETURN AI M25), INTO NORT OPOLD STREET, ROAD, INTO POII RIGHT INTO QUI STREET, INTO RU ROAD TAXI RANI UE, INTO CENTE	293 AROUND THE CIRCLE, TURNING RIGHT INTO M27, ALONG M27, LONG THE SAME ROUTE TURNING LEFT INTO M27, ALONG M27, 'H COAST ROAD (R12), INTO UMGENI ROAD,-(INTO SOLDIER'S WAY , RIGHT INTO WARWICK AVENUE, INTO CENTENARY ROAD, AND NT ROAD, RIGHT INTO BAY TERRACE, RIGHT INTO STANGER EEN STREET, RIGHT INTO FIELD STREET AND PROCEED TO SSEL STREET, LEFT INTO LEOPOLD STREET, RIGHT INTO WARWICI (, SOLDIER'S WAY, RIGHT INTO PINE STREET, INTO RUSSEL NARY ROAD AND PROCEED TO CENTENARY ROAD TAXI RANK. STREET, RIGHT INTO SOLDIER'S WAY AND PROCEED TO SOLDIER'S
12.2	NAMIBIA TO DUI FROM THE STAF POLICE STATIO ROAD TO NAMIE NEWLANDS EXF OFF-RAMP, CON	RTING POINT AT EMTSHEBHENI TAXI RANK ON №5/M V, ALONG NEWLANDS EXPRESS WAY, TURNING INT BIA, CONTINUE ALONG AN UN-NAMED ROAD, TURN I RESS WAY, INTO MR3, ALONG MR33, INTO KWAMA	MR93, ALONG MR O #6 TREE ROAL RIGHT INTO F16 1 SHU HIGHWAY (I	293 AROUND THE CIRCLE, PROCEED STRAIGHT PASSING INANDA D, ALONG F16 TREE ROAD, TURNING LEFT INTO AN UN-NAMED IREE ROAD, RIGHT INTO NEWLANDS EXPRESS WAY, ALONG W25), ALONG M25, TURN RIGHT INTO N2, ALONG N2, LEFT INTO M21 IGENI ROAD), LEFT INTO M19, INTO UMGENI ROAD (R102), ALONG
12.3	INANDA GLEBE/ TRAFFIC CIRCLI DRIVE, ALONG INTO ITHENDE I	E, INTO NEWLANDS EXPRESS WAY (P138), PASSING BHEKUZULU DRIVE, TURN LEFT INTO A ROAD LEAD DRIVE PASSING THE FIRST LEFT, TURNING LEFT JUS	INANDA POLICE ING TO NAMIBIA ST BEFORE ETH	II TAXI RANK ON M25/MR93, ALONG THE M25, PASSING THE STATION-(INTO EMASTEBHISINI OR TURN LEFT INTO BHEKUZULU AND RETURN TURNING TO BHEKUZULU DRIVE OR TURNING LEFT EMBENI BUTCHERY, ALONG THIS ROAD UNTIL THE T-JUNCTION ND PROCEED TO TAXI RANK IN EMTSHEBHENI ON M25/MR93.
12.4	FROM EMTSHEE	0049217 - EMTSHEBHENI TO UMHLANGA ROCKS : HENI TAXI RANK ON M25/MR93, ALONG MR93, INTO FF-RAMP TO THE M41, RIGHT INTO THE M41, ALONG CKS DRIVE, INTO LIGHTHOUSE ROAD, LEFT INTO TA	G THE M41, LEFT	GHWAY (M25), ALONG THE M25, LEFT INTO THE N2, ALONG THE N2, INTO AN OFF-RAMP TO UMHLANGA ROCKS DRIVE, LEFT INTO AN APPROVED TAXI RANK ON TANAGER WAY.
12.5	FROM ANY OF T INTO MR93, ALC ALONG THE N3, RIGHT INTO SOI RETURN ROUTE 4.1. FROM CENT REVERSE. 4.2. FROM SOLD IN 4.1 5. FROM ANY OF	INTO OLD DUTCH ROAD ? (LEFT INTO CENTENARY DIERS WAY AND PROCEED TO SOLDIERS WAY TAX S: ENARY ROAD TAXI RANK RETURN TO WESTERN FF IERS WAY TAXI RANK INTO PINE STREET AND PROP THE ABOVE STARTING POINTS TO DURBAN : VIA N	G M25 TURN RIGH ROAD AND PRO (I RANK AND RET REEWAY, M3 AND CEED TO THE WI IORTH COAST R(	RETURN TO STARTING POINT ALONG THE SAME ROUTE IN ESTERN FREEWAY (13) AND RETURN TO THE STARTING POINT AS DAD:
	INTO MR93, ALC (1.4) OR (1.5) AB		LONG M25, INTO	NORTH COAST ROAD, INTO UMGENI ROAD AND CONTINUE AS PER
12.6	FROM EMTSHEE LEFT INTO AN C UMHLANGA ROO RETURN ROUTE UMHLANGA ROO FROM AN APPR UMHLANGA ROO ALTERNATE1 (M25), RIGHT IN ALTERNATE2 UMHLANGA ROO INTO MR93 AND RESTRICTION	FF-RAMP TO THE M41, RIGHT INTO THE M41, ALONG CKS DRIVE, INTO LIGHTHOUSE ROAD, LEFT INTO TA EXE TO EMTSHEBHENI OVED TAXI RANK IN TANAGER WAY, ALONG TANAG CKS DRIVE, E ON-RAMP TO THE M41, ALONG THE M41, LEFT INTO TO KWAMASHU HIGHWAY, ALONG M25, INTO MR93, A CKS DRIVE, RIGHT INTO BLACKBURN ROAD, RIGHT I PROCEED TO EMTSHEBHENI TAXI RANK ON M25/MI WN OF PASSENGERS ON UMHLANGA ROCKS DRIVI	3 THE M41, LEFT INAGER WAY TO ER WAY, RIGHT I O THE N2, ALONG AND PROCEED T INTO NORTH CO. R93.	INTO LAGOON DRIVE, RIGHT INTO LIGHTHOUSE ROAD, INTO
12.7	FROM EMTSHEE	RIGHT BEFORE DEPART, PROCEED ALONG THE N	RIGHT INTO KW	AMSHAYAZAFE (OLD CASSIM STORE), PROCEED ALONG THAT ND RETURN TURNING RIGHT INTO N25 AND PROCEED AS IN (1.4)

K.	194			
M		transport		GAZETTE
Sh		Department: Transport		LGKZNG22-2019-AUG
	Source Saute	Province of KwaZulu-Nata	1	REGION: ALL
12.8	2206042100480	0049221 - PUTCO DEPOT TO DURBAN		
12.0	PUTCO DEPORT TURN LEFT INTO GROUND, CONT	SPORTS GROUND/SAWOTIFROM: EM	ITSHEBHENI TAXI RANK ON №5/MR93, ALONG M2: NG TO THE OLD PUTCO DEPORT, ALONG THIS R( Г-JUNCTION TURN RIGHT PROCEEDING UNTIL THI TURN LEFT INTO №5.	OAD TURNING LEFT JUST AFTER THE SPORTS
12.9	FROM EMTSHEE AMATIKWE(SS), ALONG N2, LEFT	AND RETURN ALONG M27, TURN LEFT	NG MR93, AROUND THE CIRCLE, PROCEED TURN TINTO MR93, ALONG MR93, INTO KWAMASHU HIGI , LEFT INT INTO INANDA ROAD, ALONG INANDA R	HWAY (M25), ALONG M25, RIGHT INTO N2,
12.10	2206OA21004R0	0049210 - NYONI THWELENYE TO DUR	BAN	
	ALONG ALONG F HIGHWAY(M25), SEA COW LAKE	ROAD TO NYONI THWELENYE, AND RE ALONG M25, RIGHT INTO THE N2, LEF ROAD, RIGHT INTO NORTH COAST RC	UND THE CIRCLE, TURNING RIGHT INTO M27, ALC ETURN TO M27, ALONG M27, LEFT INTO MR93, ALO T INTO INANDA ROAD(M21) OFF-RAMP, LEFT INTO DAD, INTO UMGENI ROAD AND CONTINUE AS PER	NG MR93, INTO MR936, INTO KWAMASHU INANDA ROAD, ALONG INANDA ROAD, INTO
12.11			VIA EMACHOBENI (INANDA) / GWALA'S HOUSE	
	POLICE STATION		RANK ON M25/MR93, ALONG MR93,AROUND THE CI DI38), ALONG NEWLANDS EXPRESS WAY, TURNIN	
	RETURN.			
	RETURN ALONG INTO M25 OFF-R COAST ROAD O	NEWLANDS EXPRESS WAY, INTO MR AMP, (LEFT INTO M21 (INANDA ROAD),	ANDS EXPRESS WAY, PROCEED ALONG NEWLAN 33, ALONG MR93, INTO KWAMASHU HIGHWAY (M24 , ALONG M21, INTO SEA COW LAKE ROAD, RIGHT 'URN LEFT INTO M19 (UMGENI ROAD) INTO UMGEN	5), ALONG M25, RIGHT INTO N2, ALONG N2,LEFT INTO NORTH COAST ROAD, RIGHT INTO NORTH
12.12	2206OA21004R0	0049214 - NGONGWENI TO DURBAN		
	P138, TURING R CONTINUE ALON OFFICE BUILDIN	IGHT AFTER PASSING EMASTEBHENI, NG THE ROAD TURNING RIGHT INTO C G AND CONTINUE PASSING ZIMELENI	3, ALONG MR93 PASSING THE TRAFFIC CIRCLE IN CONTINUE ALONG THE ROADP138, TURNING RIG DID MACHOBENI ROAD, ALONG OLD MACHOBENI STORE CONTINUE PASSING VUSUKUKHANYA PR P PROCEED TO EMTSHEBHENI TAXI RANK ON M25	HT AFTER PASSING EMASTEBHÌSINI, ROAD, TURN LEFT NEAR THE OLD POST RIMARY SCHOOL. AT THE T-JUNCTION WITH 127
12.13	2206LS2206OA0	0049231 - RETURN ROUTES: DURBAN	TO INANDA (EMTSHEBHENI TAXI RANK)	
		HWAY (M25), INTO MR93 AND PROCEE	ELD STREET, INTO ALBERT STREET, INTO UMGEN ED TO EMTSHEBHENI TAXI RANK AND TO ANY OF	
	OR			
			STREET, INTO CANNONGATE ROAD INTO THE N8, / 5), ALONG THE M25AND PROCEED AS IN (1.4.) ABC	
12.14	2206LS2206OA0	0049232 - FROM CENTENARY ROAD TA	AXI RANK.	
			T, LEFT INTO ALBERT STREET INTO UMGENI ROAD NI TAXI RANK AND TO ANY OF THE STARTING POI	
	OR			
			RIGHT INTO LEOPOLD STREET, INTO CANONGATE MASHU HIGHWAY (M25), ALONG THE M25 AND PR	
12.15	FROM ANY OF T		VAY RBAN: VIA NORTH COAST ROAD:INTO MR83,ALONG I ROAD AND CONTINUE AS PER (1.4)OR(1.5).	THE MR93, INTO KWAMASUH HIGHWAY (M25)
12.16	2206OA21004R0	0049208 - 1. MTSEBHENI TO DURBAN \	/IA EKUKHANYENI.	
	ALONG M27 ANE ALONG M25, RIG ROAD, RIGHT IN ROUTE.	BHENI TAXI RANK(DESPATCHING POIN PROCEED INTO EKUKHANYENI, RETI SHT INTO N2, ALONG THE N2, TURNING TO NORTH COAST ROAD, INTO UMGE	IT)ONM25/MR93, ALONG MR93, AROUND THA CIRC URN ALONG M27, TURNING LEFT INTO MR93, ALOI 3 LEFT AT THE OFF-RAMP TO M21(INANDA ROAD), NI ROAD AND CONTINUE AS PER(1.4) OR (1.5)BELI	NG MR93, INTO KWAMASHU HIGHWAY(M25), LEFT INTO INANDA ROAD, INTO SEA COW LAKE
12.17	2206OA2206LS0	0049211 - 1.4 MTSHEBHENI TO DURBA	N VIA NGOQOKAZI.	
	LEFT INTO MR93 ROAD)OFF-RAM	RTING POINT AT EMTSHEBHENI TAXI F 8/M25, ALONG M25, INTO KWA-MASHU P, LEFT INTO M21, INTO SEA COW LAK	RANK ON ME25/MR93,ALONG MR93 AROUND THE C HIGHWAY(M25), TURN RIGHT INTO N2, ALONG THI E ROAD, RIGHT INTO NORTH COAST ROAD, INTO RIGHT INTO WARWICK AVENUE, INTO CENTENAR)	E N2, TURN LEFT INTO THE M21 (INANDA SOLDIER'S WAY AND PROCEED TO SOLDIER'S

K		transport		CAZETTE
2		transport Department:		
		Transport		LGKZNG22-2019-AUG
	ANNOUR SAUL	Province of KwaZulu-Natal		REGION: ALL
1)	Application Nur	nber: APP0114698	2)	Gazette Number: LGKZNG22-2019-AUG
3)	Applicant: GT M ID NO. 60120809 Association: IN/		4)	Applicant Address: 187842 SANALE MHLONGO STREET INANDA DURBAN 4310
5)	Existing Licenc ID NO. 58072053	e Holder: S S MNYAKA 309084	6)	Existing Licence Holder Address: 187842 INANDA INANDA DURBAN 4360
7)	Type of applicat	ion: DECEASED TRANSFER	8)	Operating Licence Number: LGKZN1403000135
9)	Vehicle Type: M	INIBUS	10)	1 X 15 (SEATED) + 0 (STANDING)
11)	Region: GREAT			
12.1	22060A2206LS00049212 - 1.5 EMTSHEBHENI TO DURBAN VIA CONGO INANDA: CONGO TO DURBAN FROM THE STARTING POINT AT EMSTHEBHENI TAXI RANK ON M25/MR93, ALONG MR93 AROUND THE CIRCLE, TURNING RIGHT INTO M27, ALONG M27, TURNING RIGHT INTO UN-NAMED ROAD AND PROCEED TO CONGO AND RETURN ALONG THE SAME ROUTE TURNING LEFT INTO M27, ALONG M27, TURN LEFT INTO MR93, ALONG MR93, INTO KWAMASHU HIGHWAY (M25), INTO NORTH COAST ROAD (R12), INTO UMGENI ROAD,-(INTO SOLDIER'S WA AND PROCEED TO SOLDIER'S WAY TAXI RANK), OR (RIGHT INTO LEOPOLD STREET, RIGHT INTO WARWICK AVENUE, INTO CENTENARY ROAD, AND PROCEED TO CENTENARY ROAD TAXI RANK). ALTERNATIVELY UMGENI ROAD,-(LEFT INTO ARGYLE ROAD, RIGHT INTO BRICKHILL ROAD, INTO POINT ROAD, RIGHT INTO BAY TERRACE, RIGHT INTO STANGER STREET, LEFT INTO ORDNANCE ROAD, LEFT INTO SOLDIER'S WAY, RIGHT INTO QUEEN STREET, RIGHT INTO FIELD STREET AND PROCEED TO SOLDIER'S WAY TAXI RANK).SOLDIER'S WAY, RIGHT INTO QUEEN STREET, LEFT INTO LEOPOLD STREET, RIGHT INTO WARW AVENUE, INTO CENTENARY ROAD AND PROCEED TO CENTENARY ROAD TAXI RANK. SOLDIER'S WAY, RIGHT INTO BROCEED TO STREET, LEFT INTO LEOPOLD STREET, RIGHT INTO WARWICK AVENUE, INTO RUSSEL STREET, LEFT INTO LEOPOLD STREET, RIGHT INTO WARWICK AVENUE, INTO RUSSEL STREET, LEFT INTO LEOPOLD STREET, RIGHT INTO WARW AVENUE, INTO CENTENARY ROAD AND PROCEED TO CENTENARY ROAD TAXI RANK. SOLDIER'S WAY, RIGHT INTO PROCEED TO CENTENARY ROAD TAXI RANK. STREET, LEFT INTO LEOPOLD STREET, RIGHT INTO WARWICK AVENUE, INTO CENTENARY ROAD AND PROCEED TO CENTENARY ROAD TAXI RANK. RIGHT INTO LEOPOLD STREET, RIGHT INTO WARWICK AVENUE, RIGHT INTO CENTENARY ROAD AND PROCEED TO CENTENARY ROAD TAXI RANK.			LONG THE SAME ROUTE TURNING LEFT INTO M27, ALONG M27, TH COAST ROAD (R12), INTO UMOENI ROAD,-(INTO SOLDIER'S WAY , RIGHT INTO WARWICK AVENUE, INTO CENTENARY ROAD, AND NT ROAD, RIGHT INTO BAY TERRACE, RIGHT INTO STANGER EEN STREET, RIGHT INTO FIELD STREET AND PROCEED TO ISSEL STREET, LEFT INTO LEOPOLD STREET, RIGHT INTO WARWICI K. SOLDIER'S WAY, RIGHT INTO PINE STREET, INTO RUSSEL INARY ROAD AND PROCEED TO CENTENARY ROAD TAXI RANK.
12.2	WAY TAXI RANK. 22060A21004R00049215 - EMTSHEBHENI TO DURBAN VIA NAMIBIA (INANDA): NAMIBIA TO DURBAN FROM THE STARTING POINT AT EMTSHEBHENI TAXI RANK ON M25/MR93, ALONG MR93 AROUND THE CIRCLE, PROCEED STRAIGHT PASSING INANDA POLICE STATION, ALONG NEWLANDS EXPRESS WAY, TURNING INTO ff6 TREE ROAD, ALONG F16 TREE ROAD, TURNING LEFT INTO AN UN-NAMED ROAD TO NAMIBIA, CONTINUE ALONG AN UN-NAMED ROAD, TURN RIGHT INTO F16 TREE ROAD, RIGHT INTO NEVLANDS EXPRESS NEWLANDS EXPRESS WAY, INTO MR93, ALONG MR93, INTO KWAMASHU HIGHWAY (M25), ALONG M25, TURN RIGHT INTO N2, ALONG N2, LEFT INTO M21 OFF-RAMP, CONTINUE ALONG THE OFF-RAMP TO THE INTERSECTION WITH M19 (UMGENI ROAD), LEFT INTO M19, INTO UMGENI ROAD (R102), ALONG UMGENI ROAD AND CONTINUE AS PER (1.4) OR (1.5) ABOVE.			
12.3	INANDA GLEBE/ TRAFFIC CIRCLI DRIVE, ALONG INTO ITHENDE I	22060A21004R00049216 - INANDA TO DURBAN INANDA GLEBE/ NAMIBIA/ MASTEBHINI/ NONHLANHLA'S PLACE FROM EMTSHEBHENI TAXI RANK ON M25/MR93, ALONG THE M25, PASSING THE TRAFFIC CIRCLE, INTO NEWLANDS EXPRESS WAY (P138), PASSING INANDA POLICE STATION-(INTO EMASTEBHISINI OR TURN LEFT INTO BHEKUZULU DRIVE, ALONG BHEKUZULU DRIVE, TURN LEFT INTO A ROAD LEADING TO NAMIBIA AND RETURN TURNING TO BHEKUZULU DRIVE OR TURNING LEFT INTO ITHENDE DRIVE PASSING THE FIRST LEFT, TURNING LEFT JUST BEFORE ETHEMBENI BUTCHERY, ALONG THIS ROAD UNTIL THE T-JUNCTION WITH BHEKUZULU DRIVE, TURN LEFT INTO BHEKUZULU DRIVE, RIGHT INTO P138 AND PROCEED TO TAXI RANK IN EMTSHEBHENI ON M25/MR93.		
12.4	22060A21004R00049217 - EMTSHEBHENI TO UMHLANGA ROCKS : FROM EMTSHEBHENI TAXI RANK ON M25/MR33, ALONG MR93, INTO KWAMASHU HIGHWAY (M25), ALONG THE M25, LEFT INTO THE N2, ALONG THE N2, LEFT INTO AN OFF-RAMP TO THE M41, RIGHT INTO THE M41, ALONG THE M41, LEFT INTO AN OFF-RAMP TO UMHLANGA ROCKS DRIVE, LEFT INTO UMHLANGA ROCKS DRIVE, INTO LIGHTHOUSE ROAD, LEFT INTO TANAGER WAY TO AN APPROVED TAXI RANK ON TANAGER WAY.			
12.5	22060A21004R00049219 - EMTSHEBHENI TO DURBAN FROM EMTSHEBHENI TAXI RANK ON M25/MR93, ALONG MR93, INTO KWAMASHU HIGHWAY (M25), ALONG THE M25, LEFT INTO THE N2, ALONG THE N2, LEFT INTO AN OFF-RAMP TO THE M41, RIGHT INTO THE M41, ALONG THE M41, LEFT INTO AN OFF-RAMP TO UMHLANGA ROCKS DRIVE, LEFT INTO UMHLANGA ROCKS DRIVE, INTO LIGHTHOUSE ROAD, LEFT INTO TANAGER WAY TO THE APPROVED TAXI RANK IN TANAGER WAY. RETURN ROUTE: UMHLANGA ROCKS TO EMTSHEBHENI FROM AN APPROVED TAXI RANK IN TANAGER WAY, ALONG TANAGER WAY, RIGHT INTO LAGOON DRIVE, RIGHT INTO LIGHTHOUSE ROAD, INTO UMHLANGA ROCKS DRIVE, ALTERNA ROCKS DRIVE, ALTERNA ROCKS DRIVE,			
	(M25), RIGHT IN ALTERNATE 2 UMHLANGA ROO INTO MR93 AND RESTRICTION NO SETTING DO	RIGHT INTO THE ON-RAMP TO THE M41, ALONG THE M41, LEFT INTO THE N2, ALONG THE N2, LEFT INTO THE OFF-RAMP TO KWAMASHU HIGHWAY (M25), RIGHT INTO KWAMASHU HIGHWAY, ALONG M25, INTO MR93, AND PROCEED TO EMTSHEBHENI TAXI RANK ON M25/MR93. ALTERNATE 2 UMHLANGA ROCKS DRIVE, RIGHT INTO BLACKBURN ROAD, RIGHT INTO NORTH COAST ROAD, INTO KWAMASHU HIGHWAY (M25), ALONG THE M25, INTO MR93 AND PROCEED TO EMTSHEBHENI TAXI RANK ON M25/MR93. RESTRICTION NO SETTING DOWN OF PASSENGERS ON UMHLANGA ROCKS DRIVE AND BLACKBURN ROAD ON RETURN LEG, PASSENGERS TO BE DROPPED OFF		
12.6	2206OA21004R0 FROM EMTSHEE	ONLY ON FORWARD LEG. 22060A21004R00049220 - PUTCO DEPORT TO DURBAN VIA MSHAYAZAFE FROM EMTSHEBHENI TAXI RANK ON M25/MR93, ALONG M25, TURN RIGHT INTO KWAMSHAYAZAFE (OLD CASSIM STORE), PROCEED ALONG THAT ROAD, TURNING RIGHT BEFORE DEPART, PROCEED ALONG THE NARROW ROAD AND RETURN TURNING RIGHT INTO M25 AND PROCEED AS IN (1.4) OR (1.5) ABOVE.		
12.7	PUTCO DEPORT TURN LEFT INTO GROUND, CONT DRIVE, TURN RI	22060A21004R00049221 - PUTCO DEPOT TO DURBAN PUTCO DEPORT/SPORTS GROUND/SAWOTIFROM: EMTSHEBHENI TAXI RANK ON M25/MR93, ALONG M25, PASSING SHEMBE MEMEORIAL/KWAMAWULA TURN LEFT INTO A ROAD OPPOSITE THE ROAD LEADING TO THE OLD PUTCO DEPORT, ALONG THIS ROAD TURNING LEFT JUST AFTER THE SPORTS GROUND, CONTINEU PASSING KWASAWOTI, AT THE T-JUNCTION TURN RIGHT PROCEEDING UNTIL THE T-JUNCTION WHICH BECOMES WESTHAM DRIVE, TURN RIGHT PASSING THE SPORTS GROUND, TURN LEFT INTO M25.		
12.8	FROM EMTSHEE AMATIKWE(SS), ALONG N2, LEF	AND RETURN ALONG M27, TURN LEFT INTO MR93, ALONG	MR93, IN	LE, PROCEED TURNING RIGHT INTO M27, AND PROCEED TO TO KWAMASHU HIGHWAY(M25), ALONG M25, RIGHT INTO N2, D, ALONG INANDA ROAD, INTO SEA COW LAKE ROAD, RIGHT INTO

		transport		GAZETTE
23		Department:		-
1		Transport		LGKZNG22-2019-AUG
	AUGURANE ANALY	Province of KwaZulu-Natal	I	REGION: ALL
12.9	2206OA21004R0	0049210 - NYONI THWELENYE TO DUR	BAN	
	ALONG ALONG I HIGHWAY(M25),	ROAD TO NYONI THWELENYE, AND RE ALONG M25, RIGHT INTO THE N2, LEFT	UND THE CIRCLE, TURNING RIGHT INTO M27, AL TURN TO M27, ALONG M27, LEFT INTO MR93, ALC T INTO INANDA ROAD(M21) OFF-RAMP, LEFT INTO AD, INTO UMGENI ROAD AND CONTINUE AS PER	ONG MR93, INTO MR936, INTO KWAMASHU DINANDA ROAD, ALONG INANDA ROAD, INTO
12.10	2206OA21004R0	0049213 - EMSTHEBHENI TO DURBAN	VIA EMACHOBENI (INANDA) / GWALA'S HOUSE	
	POLICE STATIO		RANK ON M25/MR93, ALONG MR93,AROUND THE C DI38), ALONG NEWLANDS EXPRESS WAY, TURNI	
	RETURN.			
	RETURN ALONG INTO M25 OFF-R COAST ROAD O	S NEWLANDS EXPRESS WAY, INTO MRO RAMP, (LEFT INTO M21 (INANDA ROAD),	ANDS EXPRESS WAY, PROCEED ALONG NEWLAM 33, ALONG MR93, INTO KWAMASHU HIGHWAY (M2 , ALONG M21, INTO SEA COW LAKE ROAD, RIGHT 'URN LEFT INTO M19 (UMGENI ROAD) INTO UMGE	5), ALONG M25, RIGHT INTO N2, ALONG N2,LEFT INTO NORTH COAST ROAD, RIGHT INTO NORTH
12.11	2206OA21004R0	0049214 - NGONGWENI TO DURBAN		
	P138, TURING R CONTINUE ALOR OFFICE BUILDIN	IGHT AFTER PASSING EMASTEBHENI, NG THE ROAD TURNING RIGHT INTO O IG AND CONTINUE PASSING ZIMELENI	3, ALONG MR93 PASSING THE TRAFFIC CIRCLE IN CONTINUE ALONG THE ROADP138, TURNING RIG ILD MACHOBENI ROAD, ALONG OLD MACHOBENI STORE CONTINUE PASSING VUSUKUKHANYA PP O PROCEED TO EMTSHEBHENI TAXI RANK ON ME	GHT AFTER PASSING EMASTEBHISINI, ROAD, TURN LEFT NEAR THE OLD POST RIMARY SCHOOL. AT THE T-JUNCTION WITH 10/27
12.12	2206LS2206OA0	0049231 - RETURN ROUTES: DURBAN	TO INANDA (EMTSHEBHENI TAXI RANK)	
		HWAY (M25), INTO MR93 AND PROCEE	ELD STREET, INTO ALBERT STREET, INTO UMGEN ED TO EMTSHEBHENI TAXI RANK AND TO ANY OF	
	OR			
			STREET, INTO CANNONGATE ROAD INTO THE N3, 5), ALONG THE M25AND PROCEED AS IN (1.4.) AB	
12.13	2206LS2206OA0	0049232 - FROM CENTENARY ROAD TA	AXI RANK.	
	RIGHT INTO MAI HIGHWAY (M25) IN REVERSE.	RET ROAD, LEFT INTO ALICE STREET INTO M93, PROCEED TO EMTSHEBHEN	T, LEFT INTO ALBERT STREET INTO UMGENI ROA NI TAXI RANK AND TO ANY OF THE STARTING PO	D, INTO NORTH COAST ROAD, INTO KWAMASHU INTS MENTIONED ON THE FORWARD JOURNEY
	OR			
			RIGHT INTO LEOPOLD STREET, INTO CANONGAT MASHU HIGHWAY (M25), ALONG THE M25 AND PI	
12.14	2206OA21004R0	0049208 - 1. MTSEBHENI TO DURBAN V	/IA EKUKHANYENI.	
	ALONG M27 AND ALONG M25, RIG	BHENI TAXI RANK(DESPATCHING POIN D PROCEED INTO EKUKHANYENI, RETU GHT INTO N2, ALONG THE N2, TURNING	T)ONM25/MR93, ALONG MR93, AROUND THA CIRC URN ALONG M27, TURNING LEFT INTO MR93, ALO 6 LEFT AT THE OFF-RAMP TO M21(INANDA ROAD) NI ROAD AND CONTINUE AS PER(1.4) OR (1.5)BEL	NG MR93, INTO KWAMASHU HIGHWAY(M25), , LEFT INTO INANDA ROAD, INTO SEA COW LAKE
12.15	2206OA2206LS0	0049211 - 1.4 MTSHEBHENI TO DURBAN	N VIA NGOQOKAZI.	
	LEFT INTO MR93 ROAD)OFF-RAM	RTING POINT AT EMTSHEBHENI TAXI R 3/M25, ALONG M25, INTO KWA-MASHU I IP, LEFT INTO M21, INTO SEA COW LAK	RANK ON MF25/MR93,ALONG MR93 AROUND THE ( HIGHWAY(M25), TURN RIGHT INTO N2, ALONG TH E ROAD, RIGHT INTO NORTH COAST ROAD, INTO RIGHT INTO WARWICK AVENUE, INTO CENTENAR	IE N2, TURN LEFT INTO THE M21 (INANDA ) SOLDIER'S WAY AND PROCEED TO SOLDIER'S

		transport		CAZETTE
2		transport Department:		GAZETTE
		Transport		LGKZNG22-2019-AUG
	SAME SAME	Province of KwaZulu-Natal		REGION: ALL
1)	Application Nun	nber: APP0114795	2)	Gazette Number: LGKZNG22-2019-AUG
3)	Applicant:  □ FA ID NO. 2018/633 Association: NT		4)	Applicant Address: B59 VEZI RD OVERSPILL KWAMASHU DURBAN 4359
5)	Existing Licence ID NO. 47042051	9 Holder: M NTANZI 99089	6)	Existing Licence Holder Address: 86 ARKWEST PLACE NEWLANDS WEST DURBAN KWA-ZULU NATAL 4037
7)	Type of applicat	ion: NORMAL TRANSFER	8)	Operating Licence Number: LGKZN1403000175
9)	Vehicle Type: M	NIBUS	10)	1 X 15 (SEATED) + 0 (STANDING)
11)	Region: GREAT			
12.1	2206MY2206SA0	0049298 - NTUZUMA TO PHOENIX (UMHLANGA)		
	WITHIN NTUZU HIGHWAY RIGH RIGHT INTO LIG AND PROCEED	//A TOWNSHIP ALONG ITHENDELE DRIVE LEFT INTO NTUZ F INTO INTO M41 LEFT INTO UMHLANGA ROCKS DRIVE INTO HT HOUSE ROAD LEFT INTO AN ON RAMP TO THE M4 RIGH	UMA ACC O LIGHTH IT INTO AI	DPPING CENTRE ALONG ANY OF THE INNER CIRCLE ROUTESI TO 4 ESS ROAD INTO INDUSTRIAL PARK ROAD LEFT INTO PHOENIX OUSE ROAD LEFT INTO TANAGER WAY RIGHT INTO LAGOON DRIVE RGYLE ROAD LEFT INTO UMGENI ROAD LEFT INTO UMGENI ROAD ITIVE ROUTE ALONG THE \$25 LEFT INTO THE N2 RIGHT INTO THE
12.2	FROM ITHENDE	AMASHU HIGHWAY (M25) INTO NORTH COAST ROAD INTO	UMGENI F	G ANY OF ROUTES (S)1 TO 4 ABOVE INTO NTUZUMA ACESS ROAD ROAD (PROCEED TO SOLDIER'S WAY AND TO SOLDIER'S WAY TAXI TENARY ROAD AND PROCEED TO CENTENARY ROAD TAXI RANK.
	ROUTES 1 TO 4		N2 LEFT	G ANY OF THE INNER CIRCLE ROUTES WITHIN NTUZUMA AS PER INTO INANDA ROAD (M21) INTO SEA COW LAKE ROAD RIGHT INTO
		'ING POINT IN 1.1 ABOVE INTO KWAMASHU HIGHWAY (M25 M19) ALONG UMGENI ROAD AND PROCEED TO THE END P		TO THE N2 LEFT INTO INANDA ROAD (M21) OFF RAMP LEFT INTO S IN1.1
	DUTCH ROAD (L			THE № ALONG THE N2 LEFT INTO THE N3 ALONG THE N3 INTO OLD ) TAXI RANK OR INTO ALICE STREET RIGHT INTO SOLDIER'S WAY
	RIGHT INTO BRI SOLDIER'S WAY	CKHILL ROAD INTO POINT ROAD RIGHT INTO BAY TERRAC	CÉ RIGHT	ORTH COAST ROAD INTO UMGENI ROAD LEFT INTO ARGYLE ROAD INTO STANGER STREET LEFT INTO ORDNANCE ROAD LEFT INTO SEED TO SOLDIER'S WAY TAXI RANK OR INTO LEOPOLD STREET NARY ROAD TAXI RANK.
12.3	2206MY2206RK0	0049296 - NTUZUMA TO PINETOWN		
	NTUZUMA TOWN	SHIP ALONG ITHENDELE DRIVE LEFT INTO NTUZUMA ACC	CEDD RO	CENTRE ALONG ANY OF THE INNER CIRCLE ROUTES1 TO 4 WITHIN AD RIGHT INTO KWAMASHU HIGHWAY (M25) TURN RIGHT INTO THE ROAD (M19) INTO ST JOHNS AVENUE RIGHT INTO OLD MAIN ROAD POINT ON HILL STREET.
	FROM THE STAF	RTING POINT ABOVE ALONG THE ROUTES INDICATED ABO ROAD RIGHT INTO MOODIE STREET RIGHT INTO HILL STR		TINTO THE N2 ALONG THE N2 INTO THE N3 INTO THE M13 RIGHT PROCEED TO THE END POINT ON HILL STREET.
	VOLEK ROAD LE ESCOM ROAD R LEFT INTO MAL	FT INTO SHEPSTONE ROAD LEFT INTO REGENT STREET FIGHT INTO OLD MAIN ROAD RIGHT INTO TRAFFORD ROAD	RIGHT INT	FINTO UMGENI ROAD (M9) ALONG THE M19 RIGHT INTO OTTO TO CHELSEA AVENUE LEFT INTO CHELSEA AVENUE LEFT INTO O HILLCLIMB ROAD LEFT INTO KYALAMI ROAD INTO CIRCUIT ROAD D LEFT INTO OLD MAIN ROAD RIGHT INTO MOODIE STREET RIGHT
12.4	2206MY2206U20	0049297 - NTUZUMA TO VERULAM		
	WITHIN NTUZUM LEFT INTO R102	IA TOWNSHIP ALONG ITHENDELE DRIVE LEFT INTO NTUZU	JMA ACCI	OPPING CENTRE ALONG ANY OF THE INNER CIRCLE ROUTES ESS ROAD RIGHT INTO KWAMASHU HIGHWAY (1025) ALONG THE M25 WICK STREET LEFT INTO IRELAND STREET AND PROCEED TO AN
			DUSTRIAL	PARK ROAD LEFT INTO PHOENIX HIGHWAY LEFT INTO R02 AND
	RESTRICTION: N	IO PICKING UP OF PASSENGERS ON PHOENIX HIGHWAY.		

		<b>transport</b> Department: Transport Province of KwaZulu-Natal		GAZETTE LGKZNG22-2019-AUG REGION: ALL
1)	Application Nur	nber: APP0114800	2)	Gazette Number: LGKZNG22-2019-AUG
3)	Applicant: NS N ID NO. 64060104 Association: UN ASSOCIATION		4)	<b>Applicant Address:</b> H13 USIGANANDA ROAD NTUZUMA 4359
5)	Existing Licenc ID NO. 6312065	e Holder: BD NDLOVU 289087	6)	Existing Licence Holder Address: H13 USIGANANDA ROAD NTUZUMA 4359
7)	Type of applicate LICENCE AND (	tion: DECEASED TRANSFER AND NEW OPERATING	8)	Operating Licence Number: 1263239
9)	Vehicle Type: M	INIBUS TAXI	10)	1 X 9-16 (SEATED) + 0 (STANDING)
11)	Region: GREAT	ER NORTH		
12.1	FROM AN APPR KENSINGTON D ARMSTRONG A' WILLIAM CAMPE WALNUT ROAD,	RIVE, INTO NEWPORT AVENUE, RIGHT INTO AUBREY DRIVE VENUE, AND PROCEED TO LA-LUCIA RANK, OPPOSITE LA-LI SELL DRIVE, LEFT INTO ADDISON DRIVE LEFT INTO UMHLAM RIGHT INTO MANSFIELD ROAD, RIGHT INTO MARKET ROAD	, LEFT I JCIA MA IGA ROC	BURN ROAD, INTO NORTHWAY, LEFT INTO BEACHWAY, LEFT INTO INTO DAVID AVENUE, LEFT INTO BREAMER AVENUE, RIGHT INTO LL FROM LA-LUCIA TAXI RANK INTO ARMSTRONG AVENUE RIGHT IN CKS DRIVE, LEFT INTO NORTHWAY, INTO N.M.R AVENUE, INTO ROCEED TO RANK ON MARKET ROAD, RETURN ROUTE SAME AS1.
12.2	2206LS2206LS0	0054243 - 3. UMHLANGA ROCKS TO DURBAN CBD.		
	PROCEED TO LA AVENUE , INTO ORDINANCE RC	A-LUCIA TAXI RANK, FROM LA LUCIA TAXI RANK INTO ARMS KENSINGTON DRIVE , RIGHT INTO BEACH WAY , LEFT INTO	TRONG NORTH	IT INTO UMHLANGA ROCKS DRIVE, LEFT INTO ADDISON DRIVE, AVENUE, LEFT INTO WILLIAM CAMPBELL DRIVE, INTO NEWPORT WAY, INTO N.M.R AVENUE, INTO WALNUT ROAD, RIGHT INTO MARKET ROAD AND PROCEED TO THE RANK ON CENTENARY ROAL
12.3	2206LS2206LS0	0054244 - 4. UMHLANGA VIA LA LUCIA TO DURBAN CBD.		
	DRIVE, LEFT IN AVENUE AND PI RIGHT INTO AU BLACKBURN RC	FO WILLIAM CAMPBELL DRIVE, RIGHT INTO ARMSTRONG AV ROCEED TO LA LUCIA TAXI RANK, BACK INTO ARMSTONG A BREY DRIVE, LEFT INTO NEWPORT AVENUE , INTO KENSING	VENUE A	N, RIGHT INTO UMHLANGA ROCKS DRIVE, LEFT INTO ADDISON ND PROCEED TO LA LUCIA TAXI RANK , BACK INTO ARMSTRONG , LEFT INTO BREAMAR AVENUE , RIGHT INTO DAVID AVENUE, RIVE, RIGHT INTO BEACHWAY , RIGHT INTO NORTHWAY , INTO HT INTO LEOPOLD STREET , RIGHT INTO WARWICK AVENUE AND
12.4	2206LS2206LS0	0054245 - 5. UMHLANGA VIA REDHILL TO DURBAN CBD.		
	NEWLANDS DRI DRIVE , INTO UN	MHLANGA ROCKS DRIVE , RIGHT INTO NORTHWAY , INTO BL	, INTO I ACK BU	TO TANAGER WAY , LEFT INTO LAGOON DRIVÆ, LEFT INTO HERALD, LEFT INTO CAMPBELL DRIVE, RIGHT INTO HERRWOOD IRN ROAD, LEFT INTO NORTH COAST ROAD, INTO UMGENI ROAD, Y ROAD , TURN RIGHT AND PROCEED TO THE RANK ON CENTENARY
12.5	2206LS2206LS0	0054247 - 6. UMHLANGA VIA SOLDIERS WAY TO CENTENARY	ROAD	
	LEFT INTO THE	R WAY TO AN APPROVED TAXI RANK IN DURBAN, INTO TAN/ M4 , ALONG THE M4 , INTO STANGER STREET, RIGHT INTO CENTENARY ROAD, TURN RIGHT AND PROCEED TO THE R/	ORDAN/	AY, RIGHT INTO LAGOON DRIVE, RIGHT INTO LIGHTHOUSE ROADS, ANCE ROAD , INTO LEOPOLD STEET, RIGHT INTO WARWICK CENTENARY ROAD.
12.6	2206LS2206LS0 KZN ONLY.	0054249 - CHARTER SERVICE FROM UMHLANGA ROCKS, DU	IRBAN N	IORTH LA LUCIA TAXI RANK TO POINTS WITHIN THE PROVINCE OF
	NO PICKING UP	OR SETTING DOWN OF PASSENGERS ON ROUTE.		
12.7	FROM TAXI RAN M4, INTO NORTI ADDISON DRIVE RETURN ALONG		RIVE, INT	
12.8	FROM APPROVI ROAD PROCEEI INTO GATEWAY IRELAND STREE RESTRICTION: I FROM APPROVI LIGHTHOUSE R EXIT 190 INTO N RESTRICTION: I FROM APPROVI ROAD PROCEEI INTERSECTION RESTRICTION: I FROM APPROVI ROAD, PROCEEI INTERSECTION: I FROM APPROVI ROAD PROCEEI RANK.	D INTO UMHALANGA ROCKS DRIVE (M12), RIGHT INTO CENT TAXI RANK RIGHT INTO GATEWAY DRIVE, LEFT INTO MILLE TTO APPROVED TAXI RANK IN IRELAND STREET (NO.135) Å NO PICKING UP OR SETTING DOWN OF PASSENGERS ALON DAD PROCEED INTO UMHALANGA ROCKS DRIVE(M12)TURN (27 (WEST) INTO IRELAND STREETPROCEED TO APPROVED TAXI RANK IN UMHALANGA ROCKS (NOS20-529) RIGHT IN D INTO UMHALANGA ROCKS (NOS20-529) RIGHT IN D INTO UMHALANGA ROCKS (NOS20-529) RIGHT INTO D INTO UMHALANGA ROCKS (NOS20-529) RIGHT INTO D INTO UMHALANGA ROCKS (NOS20-529) RIGHT INTO D INTO UMHALANGA ROCKS DRIVE (M12), RIGHT INTO M41 I D INTO UMHALANGA ROCKS DRIVE (M12), RIGHT INTO M41 I D INTO UMHALANGA ROCKS DRIVE (M12), RIGHT INTO M41 INTO M27 WEST INTO IRELAND STREET INTO IRELAND STR NO PICKING UP OR SETTING DOWN OF PASSENGERS ALON D INTO IRELAND KIN UMHALANGA ROCKS (NOS20-529) RIGHT INTO D INTO IMHALANGA ROCKS DRIVE(M12), RIGHT INTO M4 INTO M27 WEST INTO IRELAND STREET INTO IRELAND STR NO PICKING UP OR SETTING DOWN OF PASSENGERS ALON D TAXI RANK IN UMHALANGA ROCKS (NOS20-529) RIGHT INTO D INTO IRELAND STREET INTO IRELAND STR	ENARY NIUM W ND RET G THE R G THE R O TAXI R G THE R TO TAN NTO R1C L AND R TO TANA TO TANA G THE R NTO TAN SRTH, LE	KOUTE. KXS (NO520-5290 RIGHT INTO LAGOON DRIVE RIGHT INTO INTO M41 TURN RIGHT INTO N2 (NORTH EXIT 190), TURN LEFT AT ANK IN IRELAND STREET (NO135) IN VERULAM AND RETURN. KOUTE. JAGER WAY, RIGHT INTO LAGOON DRIVE, RIGHT INTO LIGHTHOUSE J.TURN LEFT INTO LINK ROAD, RIGHT INTO FLANDERS DRIVE INTO ETURN. GGER WAY, RIGHT INTO LAGOON DRIVE, RIGHT INTO LIGHT HOUSE ROCEED NORTH UNTIL WE REACH M27, TURN LEFT AT KI RANK (NO135) IN VERULAMAND RETURN. JOUTE. JAGER WAY, RIGHT INTO LAGOON DRIVE, RIGHT INTO LIGHTHOUSE GOUTE. JAGER WAY, RIGHT INTO LAGOON DRIVE, RIGHT INTO LIGHTHOUSE STORT (NO135) IN VERULAMAND RETURN. JAGER WAY, RIGHT INTO LAGOON DRIVE, RIGHT INTO LIGHTHOUSE FT SIBAYA CIRCLE INTO SIBAYA DRIVE INTO SIBAYA CASINO TAXI



transport Department:

Transport Province of KwaZulu-Natal



REGION: ALL

12.9 KZPRERC2715739 - UMHLANGA ROCKS TO KWAMASHU

FROM UMHLANGA TAXI RANK (TANAGER WAY) RIGHT TO LAGOON DRIVE, RIGHT TO LIGHTHOUSE ROAD, BECOMES UMHLANGA ROCKS DRIVE, RIGHT TO GATEWAY DRIVE, INTO GATEWAY AVENUE, RIGHT TO GATEWAY PICK UP POINT AND PICK UP PASSENGERS, RIGHT TO GATEWAY AVENUE, LEFT T MILLENIUM WAY INTO M41 (R102), LEFT TO N2, OFF-RAMP TO KWAMASHU HIGHWAY (M25) OFF-RAMP AND TURN LEFT TO M21 (MALANDELA ROAD), LEFT TO KWAMASHU TAXI RANK AND RETURN ON THE SAME ROUTE.

ALTERNATIVE RETURN ROUTE 1

FROM KWAMASHU TAXI RANK RIGHT TO MALANDELA ROAD, RIGHT TO QUEEN NANDI DRIVE, RIGHT TO N2, RIGHT TO M41, LEFT TO MILLENNIUM WAY, RIGHT TO GATEWAY AVENUE, LEFT TO GATEWAY PICK UP AND DROP OFF POINT, LEFT TO GATEWAY AVENUE, RIGHT TO GATEWAY DRIVE, LEFT TO UMHLANGA ROCKS DRIVE, BECOMES LIGHTHOUSE ROAD, LEFT TO TANAGER WAY TAXI RANK.

ALTERNATIVE RETURN ROUTE2

FROM KWAMASHU TAXI RANK ROGHT TO MALANDELA ROAD, RIGHT TO M25, OFF-RAMP AND LEFT TO R102 (NORTH COAST ROAD), LEFT TO SNEEZE WOOD DRIVE, RIGHT TO GLEN ANIL STREET, LEFT TO SAGE WOOD WAY, LEFT TO UMHLANGA ROCKS DRIVE, LEFT TO ARMSTRING AVENUE, RIGHT TO CANEGATE, LEFT TO GATEWAY AVENUE, RIGHT TO GATEWAY PICK UP AND DROP OFF POINT, LEFT TO GATEWAY AVENUE RIGHT TO GATEWAY DRIVE, LEFT TO UMHLANGA ROCKS DRIVE, BECOMES LIGHTHOUSE ROAD, LEFT TO TANAGER WAY TAXI RANK.

		<b>transport</b> Department: Transport Province of KwaZulu-Natal		GAZETTE LGKZNG22-2019-AUG REGION: ALL
1)	Application Num	nber: APP0114891	2)	Gazette Number: LGKZNG22-2019-AUG
3)	Applicant: NH N ID NO. 59062003 Association: NC	20086	4)	Applicant Address: P O BOX 1044 NEW GERMANY DURBAN KWA-ZULU NATAL 3620
5)	Existing Licence ID NO. NOT APP	• Holder: NOT APPLICABLE LICABLE	6)	Existing Licence Holder Address: NOT APPLICABLE
7)	Type of applicat	ion: NEW OPERATING LICENCE	8)	Operating Licence Number: NOTAVAILABLE
9)	Vehicle Type: O	THER	10)	1 X 22 (SEATED) + 0 (STANDING)
11)	Region: UMGUN	IGUNDLOVU		
12.1	KZPRERC2795462 - SCHOLARS AND THEIR PERSONAL EFFECTS: 372 CLERMONT ROAD TO PINETOWN SENIOR PRIMARY SCHOOL START AT06H15 FROM 372CLERMONT ROAD AT THE GATE I TURN LEFT AND PICK UP AT368, 366 AND 419 CLERMONT ROAD, PROCEED AND TURN LEFT STILL ON CLERMONT ROAD, PICK UP AT456 AND 454 CLERMONT ROAD, PROCEED AND PICK UP AT446 AND 499 CLERMONT ROAD, PROCEED WITH CLERMONT ROAD AND PICK UP AT420 CLERMONT ROAD, PROCEED AND PICK UP AT208 CLERMONT ROAD, PROCEED AND PICK UP AT182 CLERMONT ROAD, PROCEED AND TURN LEFT TO 39TH AVENUE, PROCEED AND TURN LEFT ONTO CLERMONT ROAD, PROCEED AND PICK UP AT182 CLERMONT ROAD, PROCEED AND TURN LEFT ONTO MAIN AVENUE, PROCEED AND TURN LEFT ONTO CLERMONT ROAD, PROCEED AND PICK UP AT151 CLERMONT ROAD, PROCEED AND TURN LEFT ONTO MAIN AVENUE, PROCEED AND TURN RIGHT ONTO KRAUSE ROAD, PROCEED AND TURN RIGHT ONTO 28TH AVENUE, PROCEED AND PICK UP AT70 AND 72 28TH AVENUE, PROCEED AND TURN RIGHT ONTO KRAUSE ROAD, PROCEED AND TURN LEFT ONTO MINKNER ROAD, PICK UP AT19 20TH STREET, PROCEED ON MINKNER ROAD AND PICK UP AT9 20TH STREET, PROCEED ON MINKNER ROAD AND TURN LEFT ONTO POSSELT ROAD, PROCEED AND TURN LEFT ONTO OTTO VOLEK ROAD, PROCEED AND TURN RIGHT ONTO M9, PROCEED AND TURN LEFT ONTO BEVISS ROAD, PROCEED AND DROP OFF AT THE GATE OF PINETOWN JUNIOR PRIMARY SCHOOL. PROCEED AND TURN RIGHT ONTO M19, PROCEED AND TURN LEFT ONTO CHURCH LANE, PROCEED AND DROP OFF AT THE GATE OF PINETOWN SENIOR PRIMARY SCHOOL. THIS IS WHERE THE PIENDS AT07H15. IN THE AFTERNOON I START AT13H00 WITH THE SAME ROUTE IN REVERSE AND FINISH AT15H30.			

		<b>transport</b> Department: Transport Province of KwaZulu-Natal		GAZETTE LGKZNG22-2019-AUG REGION: ALL
1)	Application Nun	nber: APP0114964	2)	Gazette Number: LGKZNG22-2019-AUG
3)	Applicant: NJ NI ID NO. 62101054 Association: INF		4)	Applicant Address: 222 THEMBELIHLE LOCATION PIETERMARITZBURG KWAZULU-NATAL
5)	Existing Licence ID NO. NOT APF	e Holder: NOT APPLICABLE LICABLE	6)	3201 Existing Licence Holder Address: NOT APPLICABLE
7)		ion: NEW OPERATING LICENCE	8)	Operating Licence Number: NOTAVAILABLE
9)	Vehicle Type: M		10)	1 X 13 (SEATED) + 0 (STANDING)
11)	Region: UMGUN			
12.1	22068T22068T00053223 - INKANYEZI TO PIETERMARITZBURG (VIA DURBAN ROAD) ROUTE 1 INBOUND: FROM INKANYEZI TERMINUS - P566 OFF MSUNDUZI (KPX0065) VIA P566 TO END TO P566, RETURN P566, UNNAMED ROAD TO ASIZENZELE SCHOOL, RETURN P566, P477- N3 OR P1-5, CB DOWNES, MARKET, N3-DURBAN, COMMERCIAL, LONGMARKET, RETIEF, BERG. TO : BERG STREET RANK NO.3: PATON TO JAMES (KPX0065) OUTBOUND (RETURN) FROM (ORIGIN): BERG STREET RANK NO.3 - PATON TO JAMES (KPX0065) VIA BERG, EAST, CHURCH, GUMTREE, WILLOW, FITZSIMMONDS, OHRTMANN, N3, P477. P566 TO INKANYEZI TERMINUS- P566 OFF MSUNDUNZI (KX0065)			
12.2	ROUTE 2	053224 - INKANYEZI TO PIETERMARITZBURG (VIA C	,	
	OHRTMANN, FIT OUTBOUND (RE FROM (ORIGIN): P477, P566 TO I	SIMMONDS, WILLOW, GUMTREE, CHURCH, RETIEF, TURN) BERG STREET RANK NO.3 - PATON TO JAMES (KPO IKANYEZI TERMINUS P56 OFF MSUNDUZI (KPX0065)	ÉERG TO BERG 0026)VIA BERG S ).	ST, CHURCH, GUMTREE, WILLOW, FITZSIMMONDS, OHRTMANN, NB,
12.3	<b>RETURN TO P56</b>		AXI RANK TAKE	TO KWA-XIMBA TAXI RANK AND VIA ASIZENZELE SCHOOL AND P566 THEN PROCEED TO R603 JOIN R103 OR N3 TO PROCEED TO KANYEZIN TAXI RANK.

		<b>transport</b> Department: Transport Province of KwaZulu-Natal		GAZETTE LGKZNG22-2019-AUG REGION: ALL
1)	Application Num	nber: APP0114971	2)	Gazette Number: LGKZNG22-2019-AUG
3)	ID NO. 38081053	JOSEPH NDOVELA 162084 MALAKHE TAXI OWNERS ASSOCIATION	4)	Applicant Address: P O BOX 2538 PORTSHEPSTON 4240
5)	Existing Licence ID NO. NOT APP	• Holder: NOT APPLICABLE LICABLE	6)	Existing Licence Holder Address: NOT APPLICABLE
7)	Type of applicat	ion: NEW OPERATING LICENCE	8)	Operating Licence Number: LGKZN1003000408
9)	Vehicle Type: MI	NIBUS	10)	1 X 15 (SEATED) + 0 (STANDING)
11)	Region: UGU-OC	GWINI		
12.1	2206EX2206EZ00	0055111 - GAMALAKHE TO MARGATE.		
	TURN LEFT ONT PASS SEASLOPE MARINE DRIVE, SHEPSTONE STI ONTO MBANGO RIGHT ONTO R10 STOPPING POIN	O LOUIS BOTHA AVENUE, TURN RIGHT INTO BOBBY LOCK, <sup>-</sup> ES, PROCEED TO WARTSKI DRIVE, THROUGH ERASMUS RO TURN RIGHT ONTO FI02, TURN LEFT ONTO BAZLEY STREET REET AND BACK, TURN LEFT ONTO RYDER STREET, TURN F VALLEY ROAD AND BACK TO ALBERSVILLE ROAD, TURN LEI 02 AND BACK, TURN LEFT ONTO MAIN HARDING ROAD OR P TS.	TURN, R AD, TUR F, TURN RIGHT O FT ONTO ROCEE	NTO ESCOMBE STREET, TURN LEFT ONTO REYNOLD, TURN LEFT D UMZIMKHULU SUGAR MILL ROAD PROCEED TO MARBURG, TURN D TO R102 AND BACK TO PORT SHEPSTONE.
	UP AND DROPPI HOSPITAL MARG STATION, VILLAG EZINYONINI, IVU SERVICE STATIC PAY, PORT SHEF SHEPSTONE HIC SHEPSTONE PR PRIMARY SCHOO SKOOL, AND BAG	NG OFF PASSENGERS IN THE FOLLOWING AREA: MARGATE SATE SPORT SCHOOL, MARGATE PRE-PRIMARY SCHOOL, M SE OF HAPPINESS, CHECKERS, PICK N PAY, SHOPRITE CHE NGU, IKOMITI ST MICHAEL'S SURF BAY, SHELLY BEACH, MY DN, PORT SHEPSTONE / ESAVIDI TECHNICAL COLLEGE, OGV STONE PROVINCIAL HOSPITAL, PORT SHEPSTONE POST C SH SCHOOL, PORT SHEPSTONE JUNIOR PRIMARY SCHOOL, IMARY SCHOOL, PORT SHEPSTONE SECONDARY SCHOOL, DL, R.A ENGAR PRIMARY SCHOOL, MERLEWOOD SECONDA CK.	E EXTEN ARGATE CKERS, OLA BE WINI REC DFFICE, PORT S JAIHIND RY SCH	E PRIMARY SCHOOL, SOUTH COAST ACADEMY, MARGATE POLICE KWAMALANDELA, KWAGXAGXA, ENKONGWENI, MANABA, ACH TERMINUS, OLD MAC DONALD, DRIVE-IN, DAWN VIEW, NASH GIONAL OFFICE, OSLO BEACH, ZEBRA/MBANGO VALLEY, PICK 'N SHOPRITE CHECKERS IN PORT SHEPSTONE TOWN, PORT HEPSTONE SENIOR PRIMARY, SUID-NATAL HOERSKOOL, PORT U PRIMARY SCHOLL, MARBURG SECONDARY SCHOOL, MARBURG OOL, MERLEWOOD PRIMARY SCHOOL AND SUID-NATAL PRIMERE
12.2	2206EX2206EZ00	0056417 - GAMALAKHE VIA MARGATE VIA IVUNGU/ST MICHA	EL/SHEL	LY BEACH/IZOTSHA ROUTE DESCRIPTION:
	ESKOM, SHELLY WARSTKI DRIVE LOCK AND BACK ASSOCIATION'S QIMAABOUT, ES HAPPINESS, MAI EZINSIMBINI, LU: MARGATE.	BEACH AND BACK STILL USING MARINE DRIVE, TURN LEFT ONTO ROOSEVELDT STREET PICKING UP AND DROPPING ( , USING THE SAME ROUTE AS MENTIONED - ABOVE BACK T TAXIS PICK UP AND DROP OFF PASSENGERS FROM GAMAL IGEDLENI, KWAXABA, ST MICHAELS, SHELLY BEACH, IVUNG RGATE PRIVATE HOSPITAL, MARGATE SPORT SCHOOL, MAI STRE PLATING OR VIA ZOTSHA USING BUSHYVALE ROAD Z	INTO M DF PASS O GAM/ AKHE T U EZINY RGATE I OTSHA,	ST MICHAEL'S, TURN LEFT ONTO MARINE DRIVE, PAST SURF BAY, ARGATE TOWN, TURN RIGHT ONTO ERASMUS ROAD, PROCEED TC SENGERS, PROCEED ONTO TEDDER STREET, ACROSS BOBBY ALAKHE TOWNSHIP.STOPPING POINTS: MARGATE - GAMALKHE OWNSHIP, INKULU, THEMBALIHLE, EMQOLOMBENI, ENSAMUWINI, ONINI, MANABA, ENKONGWENI, MARGATEIN TOWN, VILLAGE OF PRE-PRIMARY, MARGATE PRIMARY, SOUTH COAST ACADEMY, AND TURN RIGHT ONTO R9, IE SHELLY BEACH, JOIN MARINE DRIVE TO
12.3	2206EX22067A00	0056418 - GAMALAKHE VIA MARGATE TO PORT SHEPSTONE	ROUTE	DESCRIPTION
	MARGATE USINC ALEXANDER RO. ROAD, PROCEEL LEFT ONTO BAZ STREET, AND BA STREET, TURN LI ROAD, TURN RIC SAME ROUTE AS FROM THE FOLL MARGATE SPOR EZIMSIMBINI, /LU MICHAEL'S, SUR PORT SHEPSTONE HIG SUID NATAL HOI PRIMARY, MERL	AD, TURN RIGHT ONTO TEDDER STREET, PROCEED TO LOL D TO ROOSEVELDT STREET, WARSTKI DRIVE, TURN LEFT O LEY STREET, TURN RIGHT ONTO CONNER STREET, TURN L CK TO RYDER STREET, TURN RIGHT ONTO ESCOMBE STRI LEFT ONTO MBANUO VALLEY ROAD AND BACK, TURN LEFT O SHT ONTO N2 AND BACK. TURN LEFT ONTO MAIN HARDING I S MENTIONED ABOVE. STOPPING POINTS: OUR TAXIS FROM OWING AREAS: CHECKERS, PRIDE AND PRIDE, MARGATE T ITS SCHOOL, MARGATE PRE - PRIMARY, VILLAGE OF HAPPII JSTRE PLATINU, KWAMALANDELA, KWAGXAGXA, SOUTH CC F BAY, ESXOM, SHELY BEACH, MYOLA, BEACH TERMINUS, NE/ESYIDI TECHNICAL COLLEGE, DUWINI REGIONAL OFFICE BH SCHOOL, PORT SHEPSTONE PROVINCIAL HOSPITAL, POI EN SKOOL, PORT SHEPSTONE SENIOR PRIMARY, PORT SHE	EED TO JIS BOTI NTO F62 EFT ON EET, TUI ONTO A ROAD, F I OUR PI OWN, M NESS, M DAST AC DRIVE E, OSLO RT SHEF EPSTON	WARSTKI DRIVE, ROOSEVELDT STREET, TURN RIGHT ONTO HA AVENUE, LINKS ROAD, BOBBY LOCK AND BACK TO PETER 10, PROCEED TO MARINE DRIVE, TURN RIGHT ONTO R102, TURN TO REYNOLD STREET, TURN LEFT ONTO DENNIS SHEPSTONE RN LEFT ONTO ROBINSON STREET, TURN LEFT ONTO REYNOLD LBERSVILLE ROAD, TURN LEFT ONTO UMZIMKHULU/OLD DURBAN ROCEED TO ESCOMBE STREET, RETURN TO MARGATE USING THE CK UP POINTS IN MARGATE PICK UP AND DROP OFF PASSENGERS ARGATE POLICE STATION, PICK 'N PAY, SHOPRITE CHECKERS, IARGATE PRIVATE HOSPITAL, EXTENSIONS&7, MARGATE AIRPORT, ADEMY, ENKONGWENI, MANABA, EZINYOWINI, KOMITI, ST INN, DAWN VIEWOLD MAC DONALD, NASH SERVICE STATION,

		transport Department:	GAZETTE
Sh		Transport	LGKZNG22-2019-AUG
- <	All and a state	Province of KwaZulu-Natal	REGION: ALL
	THE SU		
12.4	2206EX22067A00	1055114 - GAMALAKHE TO PORT SHEPSTONE VIA SHELLY BEACH ROUTE DESRIPTION	:
	PROCEED TO RE SHEPSTONE STE LEFT ONTO MBA ROAD,TURN RIG	HE TOWNSHIP, OUR TAXIS PROCEED STRAIGHT TO ST MICHAELS USING KNOX GORI (20, TURN RIGHT ONTO R012, TURN LEFT ONTO BAZLEY STREET, TURN RIGHT ONTO REET AND BACK, TURN LEFT ONTO RYDER STREET, TURN LEFT ONTO BAZLEY STREI NGO VALLEY AND BACK, TURN LEFT ONTO ALBERVILLE ROAD, TURN LEFT ONTO UM HT ONTO N2 AND BACK TO R102, TURN LEFT ONTO MAIN HARDING THROUGH ESCON AIGHT TO AIKEN STREET, TURN RIGHT ONTO R102/ N2,TURN LEFT ONTO R620 BACK 1	REYNOLD STREET, TURN LEFT ONTO DENNIS ET, TURN LEFT ONTO REYNOLD STREET, TURN ZIMKHULU SUGAR MILL ROAD /OLD DURBAN I&E STREET, TURN RIGHT ONTO REYNOLD
	STOPPING POIN	ITS.	
	PASSENGERS IN DRIVE IN NASH S SHEPSTONE PR SCHOOL, PORT SHEPSTONE PR	KHE TOWNSHIP, INKULU, EMQOLOMBENI, QINABOUT, ESIGEDLENI, KWAXABA AND TH I THE FOLLOWING AREA:- ST MICHAELS, SURF BAY, MYOLA, BEAXH TERMINUS, DAWI SERVICE STATION, ESAVIDI TECHNICAL COLLEGE, ZEBRA-MBANGO VALLEY, OGWINI OVINCIAL HOSPITAL, PORT SHEPSTONE POST OFFICE SHOPRITE CHECKERS, O.K. FU SHEPSTONE JUNIOR PRIMARY, PORT SHEPSTONE SENIOR PRIMARY, SUID-NATAL HO IMARY, PORT SHEPSTONE SECONDARY SCHOOL, JAI HINDU PRIMARY, R.A. ENGAR P EWOOD SECONDARY, MARBURG SECONDARY, MERLEWOOD PRIMARY AND MERLEW	N VIEW, OLD MAC DONALD, SHELLY BEACH, REGIONAL OFFICE, PICKS PAY, PORT JRNITURE STORE, PORT SHEPSTONE HIGH DERSKOOL, SUID-NATAL PRIMERE SKOOL, PORT RIMARY, MARBURG PRIMARY, MERLEWOOD
12.5	2206EX22067A00	056412 - GAMALAKHE TO PORT SHEPSTONE ROUTE DESCRIPTION:	
	ROAD TO ESCO RIGHT ONTO N2 ROAD, PROCEEL LOCK ROAD, TUI ROAD OR FROM BUSHVALE ROAL AREAS:- GAMAL MBANGO VALLE HOSPITAL, PICK TERMINUS, MYO ENGINE GARAG CHECKERS, MAF MARGATE PRE-F KWAMALANDEL	HE TOWNSHIP, TURN LEFT ONTO IZOTSHA/ OLD MAIN BUSHVALE ROAD, TURN RIGH WE STREET, TURN RIGHT ONTO AIKEN STREET, TURN LEFT ONTO REYNOLD STREE (R102, TURN LEFT ONTO R620, TURN LEFT ONTO MARINE DRIVE, TURN LEFT TO MARI O ONTO WARTSKI DRIVE, PROCEED TO ROOSEVELDT ROAD, TURN LEFT ONTO TEDD RN ONTO LOUIS BOTH AVENUE, TURN LEFT ONTO LINKS ROAD, PROCEED TO BOBBY BOBBY LOCK ROAD TURN RIGHT TO LINKS ROAD, TURN LEFT TO TEDDER ROAD, PR D TO GAMALAKHE OR BACK TO PORT SHEPSTONE. STOPPING POINTS: PICK UP AND AKHE TOWNSHIP, INKULU, QINABOUT, ESIGEDLENI, KWAXABA, EMQOLOMBENI, MARE Y, OGWINI REGIONAL OFFICE, NASH SERVICE STATION, PORT SHEPSTONE / ESAVIDI 'N PAY, PORT SHEPSTONE POST OFFICE, O.K. FURNITURE, SHOPRITE CHECKERS, O LA, SURF BAY, ST MICHAEL'S SHELLY BEACH, ESKOM, IVUNGU, IKOMITI EZINYONINI, E, SPAR SUPERMARKET, MANABA, ENKONGWENI, MARGATE TOWN, CHECKERS, SHO RGATE POLICE STATION, PICK'IN PAY, 'LLAGE OF HAPPINESS, MARGATE SPORTS S' PRIMARY, MARGATE PRIMARY, MARGATE AIRPORT, SOUTH COAST ACADEMY, KWAG; A, MARGATE EXTENSION 387.	T, TURN LEFT ONTO BAZLEY STREET, TURN GATE TOWN, TURN RIGHT ONTO ERASMUS ER ROAD AND BACK, TURN LEFT ONTO BOBBY LOCK ROAD, AND TURN RIGHT ONTO BUSHVALE OCEED TO ALEXANDER ROAD, TURN LEFT ONTO DROP OF PASSENGERS FROM THE FOLLOWING 3URG, PORT SHEPSTONE TOWN, ZEBRA / TECHNICAL COLLEGE, PORT SHEPSTONE LD MAC DONALD, DAWN VIEW, BEACH MANABA FEDERATED TIMBERS, BP GARAGE, PRITE TOWN, CHECKERS, SHOPPITAL,
12.6	2206EX22067A00	1056413 - GAMALAKHE TO PORT SHEPSTONE VIA IZOTSHA	
	HARDING ROAD. MBANGO VALLE SHEPSTONE STI ONTO R102, TUR STOPPING POIN QINABOUT, ESIG AREA:- IZOTSHA SECONDARY, MI SHEPSTONE PR HOERSKOOL. PC	HE TOWNSHIP PROCEED TO LAMALIA, TURN LEFT ONTO IZOTSHA/ BUSHVALE ROAD N2 AND BACK, TURN LEFT ONTO UMZIMKHULU SUGAR MILL ROAD, TURN RIGHT ONT Y ROAD AND BACK, TURN RIGHT ONTO ALBERSVILLE ROAD, PROCEED ONTO REYNO REET, PROCEED TO MARINE DRIVE AND BACK, TURN RIGHT ONTO REYNOLD STREET IN LEFT ONTO R102, TURN LEFT ONTO AIKEN STREET AND TURN LEFT ONTO ESCOM TS: GAMALAKHE - MARGATE TAXI OWNERS ASSOCIATION'S TAXIS TRANSPORT PASS ISEDLENI, EMQOLOMBENIAND THEMBALIHLE FULL OF PASSENGERS PICKING AND DR , EMNQAMULEZWENI, SKOGHEIM, MARBURG BATES AND PORT SHEPSTONE TOWN, F LERWOOD SECONDARY, MERLEYWOOD PRIMARY, MERLEWOOD PRE-PRIMARY. MA IMARY, JAI HINDU PRIMARY, PORT SHEPSTONE SECONDARY, PORT SHEPSTONE JUN DRT SHEPSTONE PROVINCIAL HOSPITAL, PORT SHEPSTONE HIGH SCHOOL, PICK 'N F DPRITE CHECKERS AND BACK TO GAMALAKHE TOWNSHIP	TO ALBERSVILLE ROAD, TÜRN RIGHT ONTO LD STREET, TURN RIGHT ONTO DENNIS PORT , TURN LEFT ONTO BAZLEY STREET, TURN LEFT BE STREET AND BACK TO GAMALAKHE. 'EINGERS FROM GAMALAKHE TOWNSHIP, IMKULU OPPING OF PASSENGERS IN THE FOLLOWING PICK AND DROP OFF LEARNERS AT MARBURG RBURG PRIMARY, R.A ENGAR PRIMARY, PORT IIOR AND SENIOR PRIMARY, SUID-NATAL

		<b>transport</b> Department: Transport Province of KwaZulu-Natal		GAZETTE LGKZNG22-2019-AUG REGION: ALL
1)	Application Nun	nber: APP0114992	2)	Gazette Number: LGKZNG22-2019-AUG
3)	Applicant:  PR ID NO. 2016/460 Association: NC	160/07	4)	Applicant Address: P.O BOX2123 WESTVILLE 3630
5)	Existing Licence ID NO. NOT APP	e Holder: NOT APPLICABLE LICABLE	6)	Existing Licence Holder Address: NOT APPLICABLE
7)	Type of applicat	ion: NEW OPERATING LICENCE	8)	Operating Licence Number: NOTAVAILABLE
9)	Vehicle Type: O	THER	10)	1 X 13 (SEATED) + 0 (STANDING)
11)	Region: UMGUN	IGUNDLOVU		
12.1	KZPRERC2795413 - CHARTER SERVICE AND THEIR PERSONAL EFFECTS. FROM @ 6 CIRCLE DRIVE TO PRE -ARRANGED PICK UP POINTS WITHIN THE PROVINCE OF KWA-ZULU NATAL AND RETURN.			

		<b>transport</b> Department: Transport Province of KwaZulu-Natal		GAZETTE LGKZNG22-2019-AUG REGION: ALL
1)	Application Nur	nber: APP0115002	2)	Gazette Number: LGKZNG22-2019-AUG
3)	Applicant:  PR ID NO. 2016/460 Association: NC	160/07	4)	Applicant Address: P.O BOX2123 WESTVILLE 3630
5)	Existing Licence ID NO. NOT APP	Holder: NOT APPLICABLE LICABLE	6)	Existing Licence Holder Address: NOT APPLICABLE
7)	Type of applicat	ion: NEW OPERATING LICENCE	8)	Operating Licence Number: NOTAVAILABLE
9)	Vehicle Type: O	THER	10)	1 X 0 (SEATED)
11)	Region: UMGUN	IGUNDLOVU		
12.1	TO PRE-ARRAN	ICE AND THEIR PERSONAL EFFECTS .FROM6 CIRCLI GED PICK UP POINTS DVINCE OF KWA-ZULU NATAL AND RETURN	E DRIVE	
12.2		13 - CHARTER SERVICE AND THEIR PERSONAL EFFE LE DRIVE TO PRE -ARRANGED PICK UP POINTS WITH		NCE OF KWA-ZULU NATAL AND RETURN.

	bepartment: Transport Province of KwaZulu	u-Natal	GAZETTE LGKZNG22-2019-AUG REGION: ALL
1)	Application Number: APP0115006	2)	Gazette Number: LGKZNG22-2019-AUG
3)	Applicant: SI HLENGWA ID NO. 8306295547080 Association: MLABA & MKHIZWANE TAXI /	4) ASSOCIATION	Applicant Address: 1417 MUTHI ROAD EMVINI AREA CATO RIDGE KWA-ZULU NATAL 3680
5)	Existing Licence Holder: SB SIBISI ID NO. 6904046225089	6)	Existing Licence Holder Address: P O BOX 160 CAMPERDOWN KWA-ZULU NATAL 3720
7)	Type of application: NORMAL TRANSFER	8)	Operating Licence Number: LGKZN1503000191
9)	Vehicle Type: MINIBUS	10)	1 X 15 (SEATED) + 0 (STANDING)
11)	Region: DURBAN WEST		
12.1	2206RK2206RK00050297 - NO 9 TAXI RANK TO PINETOWN. FROM TAXI RANK ON D1002, TURN RIGHT D1002 BECOMING D1004, TURN LEFT R103 PASS BOTHAS HILL, HILLCREST, TURN LEFT M13, PASS GILLITS, MAYTIME STORES, FIELDS HILL, TURN LEFT OLD MAIN ROAD, TURN RIGHT ANDERSON ROAD, TURN LEFT STANFIELD LANE TURN HILL STREET TAXI RANK AND RETURN TO NO. 9 ON THE SAME ROUTE.		
12.2	FROM TAXI RANK ON D1002, TURN LEFT D100 PROCEED ON EDDY HAGEN DRIVE, TURN LEI	02, TURN LEFT P423, TURN LEFT EDDY FT P1-3 TURN RIGHT P245, TURN RIGH	Y HAGEN DRIVE, TURN AROUND AT CATO RIDGE ABATTOIR, IT P385, TURN LEFT N3, TURN LEFT OLD MAIN ROAD, TURN RIGHT RANK AND RETURN TO NO.9 ON THE SAME ROUTE.

2		<b>transport</b> Department: Transport		GAZETTE LGKZNG22-2019-AUG
	SALANDAR SALAN	Province of KwaZulu-Natal		REGION: ALL
1)	Application Nur	nber: APP0115013	2)	Gazette Number: LGKZNG22-2019-AUG
3)	Applicant: DH M ID NO. 68073108 Association: BE		4)	Applicant Address: 16 GILLITS ROAD DURBAN KWAZULU NATAL 4091
5)	Existing Licence ID NO. NOT APP	e Holder: NOT APPLICABLE PLICABLE	6)	Existing Licence Holder Address: NOT APPLICABLE
7)	Type of applicat	tion: NEW OPERATING LICENCE	8)	Operating Licence Number: LGKZN1303000423
<del>)</del> )	Vehicle Type: M	INIBUS TAXI	10)	1 X 9-16 (SEATED) + 0 (STANDING)
11)	Region: DURBA	N CENTRAL		
12.1	2206LS22024E10	0053285 - DURBAN TO KOKSTAD		
	STREET, LEFT II TAXI RANK NO PICKING OF OUTBOUND:	NTO M4 / JOINING SOUTHERN FREEWAY, LEFT PASSENGERS ALONG THE WAY	'INTO N2, JOIN R56 IN	ST STREET, RIGHT INTO BROAD STREET, RIGHT INTO SMITH TO HOPE STREET, TURN RIGHT INTO DOWER STREET, KOKSTAD
		TAXI RANK IN KOKSTAD, INTO DOWER STR TAXI RANK AT BROOK STREET (THEATRE LAN		EET (F\$6), JOIN N2, INTO SOUTHERN FREEWAY (M4) AND PROCEE! JRN.
	VICTORIA EMBA MATATIELE TAX	NKMENT, LEFT M4, LEFT INTO N2 AGAIN JOINI		T INTO WEST STREET, RIGHT INTO BROAD STREET, RIGHT INTO MPY, PROCEED TO KOKSTAD (HOPE STREET), LEFT INTO
	OUTBOUND: FROM APPROVE	PASSENGERS ALONG THE WAY ED TAXI RANK IN MATATIELE, PROCEED TO KC EWAY (M4) AND PROCEED TO APPROVED TA		ET), PROCEED TOWARDS WIMPY, JOIN <b>B</b> 6 AND INTO N2 JOINING LANE, DIRECT AND RETURN.
12.3	OUTBOUND: FROM APPROVE SOUTHERN FRE	ED TAXI RANK IN MATATIELE, PROCEED TO KO		
12.3	OUTBOUND: FROM APPROVE SOUTHERN FRE 2206LS2206LS00 INBOUND: FROM APPROVE	ED TAXI RANK IN MATATIELE, PROCEED TO KO EWAY (M4) AND PROCEED TO APPROVED TAX 2053291 - DURBAN TO MOUNT FRERE ED TAXI RANK IN BROOK STREET (THEATRE L/	(I RANK ÀT THEATRE	
12.3	OUTBOUND: FROM APPROVI SOUTHERN FRE 2206LS2206LS00 INBOUND: FROM APPROVI STREET, LEFT II OUTBOUND: FROM APPROVI	ED TAXI RANK IN MATATIELE, PROCEED TO KO EWAY (M4) AND PROCEED TO APPROVED TAX 2053291 - DURBAN TO MOUNT FRERE ED TAXI RANK IN BROOK STREET (THEATRE L/ NTO M4 / SOUTHERN FREEWAY, LEFT INTO N2, ED TAXI RANK IN MOUNT FRERE, JOIN N2 TOW	KI RANK ÀT THEATRE ANE), RIGHT INTO WE JOIN R56, TURN RIGH ARDS WIMPY, JOIN R	LÂNE, DIRECT AND RETURN. ST STREET, RIGHT INTO BROAD STREET, RIGHT INTO SMITH HT TO WIMPY AND JOIN N2, PROCEED TO MOUNT FRERE. 56 AND INTO N2, JOINING SOUTHERN FREEWAY (M4) AND PROCEE
12.3	OUTBOUND: FROM APPROVE SOUTHERN FRE 2206LS2206LS00 INBOUND: FROM APPROVE STREET, LEFT II OUTBOUND: FROM APPROVE TO APPROVED	ED TAXI RANK IN MATATIELE, PROCEED TO KO EWAY (M4) AND PROCEED TO APPROVED TAX 2053291 - DURBAN TO MOUNT FRERE ED TAXI RANK IN BROOK STREET (THEATRE LA NTO M4 / SOUTHERN FREEWAY, LEFT INTO N2,	KI RANK ÀT THEATRE ANE), RIGHT INTO WE JOIN R56, TURN RIGH ARDS WIMPY, JOIN R	LÂNE, DIRECT AND RETURN. ST STREET, RIGHT INTO BROAD STREET, RIGHT INTO SMITH HT TO WIMPY AND JOIN N2, PROCEED TO MOUNT FRERE. 56 AND INTO N2, JOINING SOUTHERN FREEWAY (M4) AND PROCEE
	OUTBOUND: FROM APPROVE SOUTHERN FRE 2206LS2206LS00 INBOUND: FROM APPROVE STREET, LEFT II OUTBOUND: FROM APPROVE 2206LS32020R1 INBOUND: FROM APPROVE STREET, LEFT II	ED TAXI RANK IN MATATIELE, PROCEED TO KO EWAY (M4) AND PROCEED TO APPROVED TAX 20053291 - DURBAN TO MOUNT FRERE ED TAXI RANK IN BROOK STREET (THEATRE L/ NTO M4 / SOUTHERN FREEWAY, LEFT INTO N2, ED TAXI RANK IN MOUNT FRERE, JOIN N2 TOW TAXI RANK IN BROOK STREET (THEATRE LANE 20053296 - DURBAN TO BUTTERWORTH ED TAXI RANK IN BROOK STREET (THEATRE L/	ANE), RIGHT INTO WE JOIN R56, TURN RIGH ARDS WIMPY, JOIN R ), DIRECT AND RETU	LÂNE, DIRECT AND RETURN. ST STREET, RIGHT INTO BROAD STREET, RIGHT INTO SMITH HT TO WIMPY AND JOIN N2, PROCEED TO MOUNT FRERE. 56 AND INTO N2, JOINING SOUTHERN FREEWAY (M4) AND PROCEE
	OUTBOUND: FROM APPROVE SOUTHERN FRE 2206LS2206LS00 INBOUND: FROM APPROVE TO APPROVE TO APPROVED 2206LS32020R1 INBOUND: FROM APPROVE STREET, LEFT II TSOLO JUNCTIO	ED TAXI RANK IN MATATIELE, PROCEED TO KO EWAY (M4) AND PROCEED TO APPROVED TAX 20053291 - DURBAN TO MOUNT FRERE ED TAXI RANK IN BROOK STREET (THEATRE L/ NTO M4 / SOUTHERN FREEWAY, LEFT INTO N2, ED TAXI RANK IN MOUNT FRERE, JOIN N2 TOW TAXI RANK IN BROOK STREET (THEATRE LANE 20053296 - DURBAN TO BUTTERWORTH ED TAXI RANK IN BROOK STREET (THEATRE L/ NTO M4 / SOUTHERN FREEWAY, LEFT INTO N2,	ANE), RIGHT INTO WE JOIN R56, TURN RIGH ARDS WIMPY, JOIN R ), DIRECT AND RETU	LÂNE, DIRECT AND RETURN. ST STREET, RIGHT INTO BROAD STREET, RIGHT INTO SMITH HT TO WIMPY AND JOIN N2, PROCEED TO MOUNT FRERE. 56 AND INTO N2, JOINING SOUTHERN FREEWAY (M4) AND PROCEE RN. ST STREET, RIGHT INTO BROAD STREET, RIGHT INTO SMITH
	OUTBOUND: FROM APPROVE SOUTHERN FRE 2206LS2206LS00 INBOUND: FROM APPROVE STREET, LEFT II OUTBOUND: FROM APPROVE 2206LS32020R1 INBOUND: FROM APPROVE STREET, LEFT II TSOLO JUNCTIO NO PICKING OF OUTBOUND: FROM APPROVE	ED TAXI RANK IN MATATIELE, PROCEED TO KO EWAY (M4) AND PROCEED TO APPROVED TAX 2053291 - DURBAN TO MOUNT FRERE ED TAXI RANK IN BROOK STREET (THEATRE LI NTO M4 / SOUTHERN FREEWAY, LEFT INTO N2, ED TAXI RANK IN MOUNT FRERE, JOIN N2 TOW TAXI RANK IN BROOK STREET (THEATRE LANE 2053296 - DURBAN TO BUTTERWORTH ED TAXI RANK IN BROOK STREET (THEATRE LI NTO M4 / SOUTHERN FREEWAY, LEFT INTO N2, ON INTO MTATA, IDUTYWA, BUTTERWORTH. PASSENGERS ALONG THE WAY ED TAXI RANK IN BUTTERWORTH, INTO INDUT	(I RANK ÀT THEATRE ANE), RIGHT INTO WE JOIN R56, TURN RIGH ARDS WIMPY, JOIN R E), DIRECT AND RETU ANE), RIGHT INTO WE JOIN R56, TURN RIGH YWA, INTO MT. FRERI	LÁNE, DIRECT AND RETURN. ST STREET, RIGHT INTO BROAD STREET, RIGHT INTO SMITH HT TO WIMPY AND JOIN N2, PROCEED TO MOUNT FRERE. 56 AND INTO N2, JOINING SOUTHERN FREEWAY (M4) AND PROCEE RN. ST STREET, RIGHT INTO BROAD STREET, RIGHT INTO SMITH HT TO WIMPY, JOIN N2, PASSING MT. AYLIFF, MR. FRERE, QUMBU,
12.4	OUTBOUND: FROM APPROVI SOUTHERN FRE 2206LS2206LS00 INBOUND: FROM APPROVI STREET, LEFT II OUTBOUND: FROM APPROVE 2206LS32020R1 INBOUND: FROM APPROVI STREET, LEFT II TSOLO JUNCTIO NO PICKING OF OUTBOUND: FROM APPROVI N2 JOINING SOL	ED TAXI RANK IN MATATIELE, PROCEED TO KO EWAY (M4) AND PROCEED TO APPROVED TAX 2053291 - DURBAN TO MOUNT FRERE ED TAXI RANK IN BROOK STREET (THEATRE LI NTO M4 / SOUTHERN FREEWAY, LEFT INTO N2, ED TAXI RANK IN MOUNT FRERE, JOIN N2 TOW TAXI RANK IN BROOK STREET (THEATRE LANE 2053296 - DURBAN TO BUTTERWORTH ED TAXI RANK IN BROOK STREET (THEATRE LI NTO M4 / SOUTHERN FREEWAY, LEFT INTO N2, ON INTO MTATA, IDUTYWA, BUTTERWORTH. PASSENGERS ALONG THE WAY ED TAXI RANK IN BUTTERWORTH, INTO INDUT	(I RANK ÀT THEATRE ANE), RIGHT INTO WE JOIN R56, TURN RIGH ARDS WIMPY, JOIN R E), DIRECT AND RETU ANE), RIGHT INTO WE JOIN R56, TURN RIGH YWA, INTO MT. FRERI	LÂNE, DIRECT AND RETURN. ST STREET, RIGHT INTO BROAD STREET, RIGHT INTO SMITH 1T TO WIMPY AND JOIN N2, PROCEED TO MOUNT FRERE. 56 AND INTO N2, JOINING SOUTHERN FREEWAY (M4) AND PROCEE RN. ST STREET, RIGHT INTO BROAD STREET, RIGHT INTO SMITH 1T TO WIMPY, JOIN N2, PASSING MT. AYLIFF, MR. FRERE, QUMBU, E, INTO MT. AYLIFF, JOIN 24 TOWARDS WIMPY, JOIN R56 AND INTO
12.4	OUTBOUND: FROM APPROVE SOUTHERN FRE 2206LS2206LS00 INBOUND: FROM APPROVE STREET, LEFT II OUTBOUND: FROM APPROVE O APPROVED 2206LS32020R1 INBOUND: FROM APPROVE STREET, LEFT II TSOLO JUNCTIO NO PICKING OF OUTBOUND: FROM APPROVE NO PICKING OF OUTBOUND: FROM APPROVE N2 JOINING SOU 2206LS2206LS00 INBOUND: FROM APPROVE SMITH STREET,	ED TAXI RANK IN MATATIELE, PROCEED TO KO EWAY (M4) AND PROCEED TO APPROVED TAX 2053291 - DURBAN TO MOUNT FRERE ED TAXI RANK IN BROOK STREET (THEATRE L/ NTO M4 / SOUTHERN FREEWAY, LEFT INTO P, ED TAXI RANK IN MOUNT FRERE, JOIN N2 TOW TAXI RANK IN BROOK STREET (THEATRE LANE 2053296 - DURBAN TO BUTTERWORTH ED TAXI RANK IN BROOK STREET (THEATRE L/ NTO M4 / SOUTHERN FREEWAY, LEFT INTO N2, NI INTO MTATA, IDUTYWA, BUTTERWORTH. PASSENGERS ALONG THE WAY ED TAXI RANK IN BUTTERWORTH, INTO INDUT JTHERN FREEWAY (M4) AND PROCEED TO APP 2053297 - DURBAN TO KING WILLIAMSTOWN ED TAXI RANK IN BROOK STREET, LEFT INTO T	KI RANK ÀT THEATRE ANE), RIGHT INTO WE JOIN R56, TURN RIGH ARDS WIMPY, JOIN R 5), DIRECT AND RETU ANE), RIGHT INTO WE JOIN R56, TURN RIGH YWA, INTO MT. FRERI PROVED TAXI RANK II PROVED TAXI RANK II	LÁNE, DIRECT AND RETURN. ST STREET, RIGHT INTO BROAD STREET, RIGHT INTO SMITH HT TO WIMPY AND JOIN N2, PROCEED TO MOUNT FRERE. 56 AND INTO N2, JOINING SOUTHERN FREEWAY (M4) AND PROCEE RN. ST STREET, RIGHT INTO BROAD STREET, RIGHT INTO SMITH HT TO WIMPY, JOIN N2, PASSING MT. AYLIFF, MR. FRERE, QUMBU, E, INTO MT. AYLIFF, JOIN N2, PASSING MT. AYLIFF, MR. FRERE, QUMBU, BROOK STREET (THEATRE LANE), DIRECT AND RETURN. T INTO WEST STREET, RIGHT INTO BROAD STREET, RIGHT INTO TO WIMPY, INTO N2, PROCEED TO MT. AYLIFF, MT. FRERE, QUMBU
	OUTBOUND: FROM APPROVE SOUTHERN FRE 2206LS2206LS00 INBOUND: FROM APPROVE STREET, LEFT II OUTBOUND: FROM APPROVED 2206LS32020R1 INBOUND: FROM APPROVE STREET, LEFT II TSOLO JUNCTIC NO PICKING OF OUTBOUND: FROM APPROVE N2 JOINING SOU 2206LS2206LS00 INBOUND: FROM APPROVE SMITH STREET, TSOLO JUNCTIC	ED TAXI RANK IN MATATIELE, PROCEED TO KO EWAY (M) AND PROCEED TO APPROVED TAX 20053291 - DURBAN TO MOUNT FRERE ED TAXI RANK IN BROOK STREET (THEATRE LI NTO M4 / SOUTHERN FREEWAY, LEFT INTO №, ED TAXI RANK IN MOUNT FRERE, JOIN № TOW TAXI RANK IN BROOK STREET (THEATRE LANE 20053296 - DURBAN TO BUTTERWORTH ED TAXI RANK IN BROOK STREET (THEATRE LANE 20053296 - DURBAN TO BUTTERWORTH ED TAXI RANK IN BROOK STREET (THEATRE LI NTO M4 / SOUTHERN FREEWAY, LEFT INTO №, IN INTO MTATA, IDUTYWA, BUTTERWORTH. PASSENGERS ALONG THE WAY ED TAXI RANK IN BUTTERWORTH, INTO INDUT 20153297 - DURBAN TO KING WILLIAMSTOWN ED TAXI RANK IN BROOK STREET, LEFT INTO TO 2053297 - DURBAN TO KING WILLIAMSTOWN	KI RANK ÀT THEATRE ANE), RIGHT INTO WE JOIN R56, TURN RIGH ARDS WIMPY, JOIN R 5), DIRECT AND RETU ANE), RIGHT INTO WE JOIN R56, TURN RIGH YWA, INTO MT. FRERI PROVED TAXI RANK II PROVED TAXI RANK II	LÁNE, DIRECT AND RETURN. ST STREET, RIGHT INTO BROAD STREET, RIGHT INTO SMITH HT TO WIMPY AND JOIN N2, PROCEED TO MOUNT FRERE. 56 AND INTO N2, JOINING SOUTHERN FREEWAY (M4) AND PROCEE RN. ST STREET, RIGHT INTO BROAD STREET, RIGHT INTO SMITH HT TO WIMPY, JOIN N2, PASSING MT. AYLIFF, MR. FRERE, QUMBU, E, INTO MT. AYLIFF, JOIN N2, PASSING MT. AYLIFF, MR. FRERE, QUMBU, N BROOK STREET (THEATRE LANE), DIRECT AND RETURN. T INTO WEST STREET, RIGHT INTO BROAD STREET, RIGHT INTO FO WIMPY, INTO N2, PROCEED TO MT. AYLIFF, MT. FRERE, QUMBU
12.4	OUTBOUND: FROM APPROVE SOUTHERN FRE 2206LS2206LS00 INBOUND: FROM APPROVE STREET, LEFT II OUTBOUND: FROM APPROVE 2206LS32020R1 INBOUND: FROM APPROVE STREET, LEFT II TSOLO JUNCTIO NO PICKING OF OUTBOUND: FROM APPROVE N2 JOINING SOU 2206LS2206LS00 INBOUND: FROM APPROVE SMITH STREET, TSOLO JUNCTIO NO PICKING OF OUTBOUND: FROM APPROVE	ED TAXI RANK IN MATATIELE, PROCEED TO KO EWAY (M4) AND PROCEED TO APPROVED TAX 2053291 - DURBAN TO MOUNT FRERE ED TAXI RANK IN BROOK STREET (THEATRE L) NTO M4 / SOUTHERN FREEWAY, LEFT INTO N2, ED TAXI RANK IN MOUNT FRERE, JOIN N2 TOW TAXI RANK IN BROOK STREET (THEATRE LANE 2053296 - DURBAN TO BUTTERWORTH ED TAXI RANK IN BROOK STREET (THEATRE LANE 2053296 - DURBAN TO BUTTERWORTH ED TAXI RANK IN BROOK STREET (THEATRE LANE 2053296 - DURBAN TO BUTTERWORTH ED TAXI RANK IN BROOK STREET (THEATRE LANE 2053297 - DURBAN TO BUTTERWORTH, INTO INDUT 2053297 - DURBAN TO KING WILLIAMSTOWN ED TAXI RANK IN BROOK STREET, LEFT INTO TO 2053297 - DURBAN TO KING WILLIAMSTOWN ED TAXI RANK IN BROOK STREET, LEFT INTO TO 2053297 - DURBAN TO KING WILLIAMSTOWN ED TAXI RANK IN BROOK STREET, LEFT INTO TO 2053297 - DURBAN TO KING WILLIAMSTOWN ED TAXI RANK IN BROOK STREET, LEFT INTO TO 2053297 - DURBAN TO KING WILLIAMSTOWN, INTO M 20 TAXI RANK IN KING WILLIAMSTOWN, INTO M	KI RANK AT THEATRE ANE), RIGHT INTO WE JOIN R56, TURN RIGH ARDS WIMPY, JOIN R E), DIRECT AND RETU ANE), RIGHT INTO WE JOIN R56, TURN RIGH YWA, INTO MT. FRERI PROVED TAXI RANK II THEATRE LANE, RIGH TO N2, TURN RIGHT JRN RIGHT TO KOMG.	LÁNE, DIRECT AND RETURN. ST STREET, RIGHT INTO BROAD STREET, RIGHT INTO SMITH HT TO WIMPY AND JOIN N2, PROCEED TO MOUNT FRERE. 56 AND INTO N2, JOINING SOUTHERN FREEWAY (M4) AND PROCEE RN. ST STREET, RIGHT INTO BROAD STREET, RIGHT INTO SMITH HT TO WIMPY, JOIN N2, PASSING MT. AYLIFF, MR. FRERE, QUMBU, E, INTO MT. AYLIFF, JOIN N2, PASSING MT. AYLIFF, MR. FRERE, QUMBU, N BROOK STREET (THEATRE LANE), DIRECT AND RETURN. T INTO WEST STREET, RIGHT INTO BROAD STREET, RIGHT INTO FO WIMPY, INTO N2, PROCEED TO MT. AYLIFF, MT. FRERE, QUMBU
12.4	OUTBOUND: FROM APPROVI SOUTHERN FRE 2206LS2206LS00 INBOUND: FROM APPROVI STREET, LEFT II OUTBOUND: FROM APPROVED 2206LS32020R1 INBOUND: FROM APPROVED STREET, LEFT II TSOLO JUNCTION NO PICKING OF OUTBOUND: FROM APPROVE SUBOUND: FROM APPROVE SMITH STREET, TSOLO JUNCTION NO PICKING OF OUTBOUND: FROM APPROVE SMITH STREET, TSOLO JUNCTION NO PICKING OF OUTBOUND: FROM APPROVE SMITH STREET, TSOLO JUNCTION NO PICKING OF OUTBOUND: FROM APPROVE JOIN N2, TOWAH	ED TAXI RANK IN MATATIELE, PROCEED TO KO EWAY (M4) AND PROCEED TO APPROVED TAX 2053291 - DURBAN TO MOUNT FRERE ED TAXI RANK IN BROOK STREET (THEATRE L) NTO M4 / SOUTHERN FREEWAY, LEFT INTO N2, ED TAXI RANK IN MOUNT FRERE, JOIN N2 TOW TAXI RANK IN BROOK STREET (THEATRE LANE 2053296 - DURBAN TO BUTTERWORTH ED TAXI RANK IN BROOK STREET (THEATRE LANE 2053296 - DURBAN TO BUTTERWORTH ED TAXI RANK IN BROOK STREET (THEATRE LANE 2053296 - DURBAN TO BUTTERWORTH ED TAXI RANK IN BROOK STREET (THEATRE LANE 2053297 - DURBAN TO BUTTERWORTH, INTO INDUT 2053297 - DURBAN TO KING WILLIAMSTOWN ED TAXI RANK IN BROOK STREET, LEFT INTO TO 2053297 - DURBAN TO KING WILLIAMSTOWN ED TAXI RANK IN BROOK STREET, LEFT INTO TO 2053297 - DURBAN TO KING WILLIAMSTOWN ED TAXI RANK IN BROOK STREET, LEFT INTO TO 2053297 - DURBAN TO KING WILLIAMSTOWN ED TAXI RANK IN BROOK STREET, LEFT INTO TO 2053297 - DURBAN TO KING WILLIAMSTOWN, INTO M 20 TAXI RANK IN KING WILLIAMSTOWN, INTO M	KI RANK AT THEATRE ANE), RIGHT INTO WE JOIN R56, TURN RIGH ARDS WIMPY, JOIN R E), DIRECT AND RETU ANE), RIGHT INTO WE JOIN R56, TURN RIGH YWA, INTO MT. FRERI PROVED TAXI RANK II THEATRE LANE, RIGH TO N2, TURN RIGHT JRN RIGHT TO KOMG.	LÁNE, DIRECT AND RETURN. ST STREET, RIGHT INTO BROAD STREET, RIGHT INTO SMITH HT TO WIMPY AND JOIN N2, PROCEED TO MOUNT FRERE. S6 AND INTO N2, JOINING SOUTHERN FREEWAY (M4) AND PROCEE RN. ST STREET, RIGHT INTO BROAD STREET, RIGHT INTO SMITH HT TO WIMPY, JOIN N2, PASSING MT. AYLIFF, MR. FRERE, QUMBU, E, INTO MT. AYLIFF, JOIN N2, PASSING MT. AYLIFF, MR. FRERE, QUMBU, T INTO WEST STREET (THEATRE LANE), DIRECT AND RETURN. T INTO WEST STREET, RIGHT INTO BROAD STREET, RIGHT INTO TO WIMPY, INTO N2, PROCEED TO MT. AYLIFF, MT. FRERE, QUMBU, A, INTO KING WILLIAMSTOWN.

		<b>transport</b> Department: Transport Province of KwaZulu-Nata	ıl	GAZETTE LGKZNG22-2019-AUG REGION: ALL
12.7	2206LS3202US1	0053283 - DURBAN TO UMTATA		
	STREET, LEFT I		EATRE LANE), RIGHT INTO WEST STREET, RIGHT ነY, LEFT INTO №, JOIN R56, TURN RIGHT TO WIMP JGE ROAD UMTATA.	
	NO PICKING OF	PASSENGERS ALONG THE WAY		
			O PORT SHEPSTONE AND JOIN № INTO DURBAN EET (THEATRE LANE), DIRECT AND RETURN.	JOINING SOUTHERN FREEWAY (M4) AND
12.8	2206LS2206LS00	0053294 - FROM DURBAN TO MOUNT F	LETCHER	
	INBOUND: FROM APPROVED TAXI RANK IN BROOK STREET (THEATRE LANE), RIGHT INTO WEST STREET, LEFT INTO RUSSELL STREET, LEFT JOIN <b>13</b> (PIETERMARITZBURG FREEWAY), JOIN <b>R</b> 56, RICHMOND PASS IXOPO, UMZIMKULU, RIGHT TO WIMPY INTO KOKSTAD, CEDARVILLE MATATIELE INTO FLETCHER			
	NO PICKING UP OF PASSENGERS ALONG THE WAY			
			FLETCHER, INTO MATATIELE, INTO CEDARVILLE, IREET AND PROCEED TOWARDS APPROVED TAX	
12.9	2206LS2206LS00	0053313 - DURBAN TO TSOLO.		
			ROAD STREET, SMITH STREET TURN RIGHT , JOIN LEFT PASS MOUNT ALYIFF, MOUNT FRERE, QUMI	

		transport		GAZETTE
2		Department:		
		Transport		REGION: ALL
	AASISUKANE SAAR	Province of KwaZulu-Natal		REGION: ALL
1)	Application Nur	nber: APP0115027	2)	Gazette Number: LGKZNG22-2019-AUG
3)	Applicant: JA N ID NO. 47041802		4)	Applicant Address: P O BOX 8126
	Association: MA	AFUNZE MPUMUZA INADI INCWADI T.O.A		CUMBERWOOD KWAZULU NATAL 3235
5)	Existing Licence ID NO. 40010355	<b>e Holder</b> : MP NTULI 570088	6)	Existing Licence Holder Address: BENONI BENONI BENONI
				KWA-ZULU NATAL 1500
7)	Type of applicat LICENCE	tion: DECEASED TRANSFER AND NEW OPERATING	8)	Operating Licence Number: LKNKZN0114122
9)	Vehicle Type: M		10)	1 X 15 (SEATED) + 0 (STANDING)
11)	Region: UMGUN			
12.1		0053554 - CHARTER SERVICE		
	FROM MAFUNZE PASSENGERS C		THE PF	ROVINCE OF KZN ONLY. NO PICKING UP OR SETTING DOWN OF
12.2	22068T22068T00	0053555 - 1. MAFUNZE TO PIETERMARITZBURG		
	INBOUND. FROM: MAFUNZ	E ROUTE VIA D1123, D1124, MR 7, EDENDALE, LONGMARKET	, RETIE	F, BERG TO BERG STREET RANK NO.5 – BELOW EAST (KPC0028).
		REET RANK NO. 5 - BELOW EAST (KPC0028)" :G, EAST, PIETERMARITZ, PINE, KEATE, EDENDALE, MR7, D1	124, D1′	23 TO MAFUNZE – D1123(KPV0036).
12.3	22068T22068T00	0053556 - 2. GIBSON GATE TO PITERMARITZBURG		
	ROUTE: VIA UNI	1: GIBSON GATE TERMINUS – SEVONTEIN PRISON (KPV0032) NAMED ROAD, D1124, MR7, EDENDALE, LONGMARKET, RETIE ET RANK NO.5 – BELOW EAST (KPC0028).		G
	ROUTE VIA BER	DM: BERG STREET RANK, NO. 5 BELOW EAST (KPC0028). IG, EAST, PIETERMARITZ, PINE, KEATE, EDENDALE, MR7, D1 IE TERMINUS – SEVONTEIN PRISON (KPV0032).	124, UN	NAMED ROAD
12.4	22068T22068T00	0053557 - 3. ZONDI STORE TO PIETERMARITZBURG .		
		1: MAFAKATHINI – ZONDI STORE – D1122/P 402 (KPV0012). 22, MR7, EDENDALE, LONGMARKET, RETIEF, BERG TO BERG	STREE	T RANK NO5 – BELOW EAST (KPC0028).
	ROUTE VIA BER	DM:BERG STREET RANK NO.5 BELOW EAST (KPC0028). IG, EAST, PIETERMARITZ, PINE, KEATE, EDENDALE, MI⊄, D1	12 TO M	AFAKATHINI– ZONDI STORE – D1122/P402 (KPV0012).
12.5	22068T22068T00	0053558 - 4. MASWAZINI TO PIETERMARITZBURG		
		1: MASWAZINI TERMINUS – D1139 (KPV0084). 39, P402, MR7, EDENDALE, LONGMARKET, RETIEF, BERG TO	BERG S	STREET RANK NO5 – BELOW EAST (KPC0028).
		DM: BERG STREET RANK NO.5 BELOW EAST (KPC0028) RG, EAST, PIETERMARITZ, PINE, KEATE, EDENDALE, MR, D'	1139 TC	MASWAZINI TERMINUS – D1139 (KPV0084).
12.6		0053559 - MAGWAGWA TO PIETERMARITZBURG		
		M MAGWAGWA TERMINUS – P390 (KPV0016). 0, P399, MR7, EDENDALE, LONGMARKET, RETIEF, BERG TO	EAST S	REET CLINIC RANK- EAST OF BOOM (KPC0084).
		OM EAST STREET CLINIC RANK- EAST OFF BOOM (KPC0084) ST, BOOM, PINE, KEATE, EDENDALE, MR7, P390, P399 TO MAC		A TERMINUS- P390 (KPV0016).
12.7	_	0053560 - TAFULENI TO PIETERMARITZBURG		
		/I TAFULENI TERMINUS – D1128 (KPV0062) 28, MR7, EDENDALE, LONGMARKET, RETIEF, BERG, EAST TC	EAST S	STREET CLINIC RANK- EAST OF BOOM (KPC0084).
		DM EAST STREET CLINIC RANK- EAST OFF BOOM (KPC0084) T, BOOM, PINE, KEATE, EDENDALE, MR7, D1128 TO TAFULEN		NUS– D1128 (KPV0062).

		<b>transport</b> Department: Transport <b>Province of KwaZulu-Natal</b>		GAZETTE LGKZNG22-2019-AUG REGION: ALL		
12.8	22068T22068T0	0053561 - DINDI TO PIETERMARITZBURG				
	INBOUND: FROM DINDI TERMINUS – D1126 (KPV0068) TO EAST STREET CLINIC RANK – EAST OFF BOOM (KPC0084). ROUTE: D1126, MR7, MOSES MABHIDA (EDENDALE), LANGALIBALELE (LONGMARKET), RETIEF, HOOSEN HAFFEJEE (BERG), MASUKWANA (EAST).					
	OUTBOUND: FROM EAST STREET CLINIC RANK – EAST OFF BOOM (KPC0084) TO DINDI TERMINUS – (KPV0068) ROUTE: MASUKWANA (EAST), BOON, PINE, MOSES MABHIDA (EDENDALE), MR7, D1126.					
	ALTERNATIVE ROUTINGS					
	NONE					
	RESTRICTION					
	NONE					
	SPECIAL COND	ITIONS				
	NONE					
	DISPUTES AGA	INST MAFUNZE, MPUMUZA, INADI, INCWADI	TAXI ASSOCIATION			
	NONE.					
12.9		0053563 - ELANDSKOP TO PIETERMARITZBU				
	ROUTE: D1122,	MR7, MOSES MABHIDA (EDENDALE), LANGA	IUS MR7/ D1123 (KPV0023) TO BERG STREET LIBALELE (LONGMARKET), RETIEF, HOOSEI	N HAFFEJEE (BERG).		
		N HAFFEJEE (BERG), MASUKWANA (EAST),	IT (KPC0028) TO ELANDSKOP – ZONDI STOR BOOM, PIETERMARITZ, PINE, MOSES MABH			
	RESTRICTION. NONE. SPECIAL COND NONE					
12.10		INST MAFUNZE, MPUMUZA, INADI, INCWADI 0053564 - 9. DEEPDALE TO PIETERMARITZE				
		M: DEEPDALE TO BERG STREET RANK NO9				
			IBALELE (LONGMARKET), RETIEF, HOOSEN	HAFFEJEE (BERG).		
		OM: BERG STREET RANK NO.5 – BELOW EA				
	ROUTE: HOOSI	EN HAFFEJEE (BERG), MASUKWANA (EAST)	PIETERMARITZ, PINE, MOSES MABHIDA(ED	ENDALE), MR7, P124.		
	ALTERNATIVE			<i>μ</i>		
	NONE RESTRICTION					
	NONE SPECIAL CONE	DITIONS				
	NONE DISPUTES AGA NONE.	NINST MAFUNZE, MPUMUZA, INADI, INCWAD	TAXI ASSOCIATION			
12.11		0053565 - 10. NCWADI TO PIETERMARITZBU	RG			
	INBOUND FROM	M: NCWADI TO BERG STREET RANK NO.5 -	BELOW EAST (KPC0028).			
	ROUTE: P121, N	IR7, MOSES MABHIDA (EDENDALE), LANGAI	IBALELE (LONGMARKET), RETIEF, HOOSEN	HAFFEJEE (BERG).		
	OUTBOUND FR	COM: BERG STREET RANK NO.5 – BELOW EA	ST (KPC0028) TO NCWADI.			
	ROUTE: HOOSI	EN HAFFEJEE (BERG), MASUKWANA (EAST)	PIETERMARITZ, PINE, MOSES MABHIDA (ED	DENDALE), MR7, P121.		
	DISPUTES AGA NONE	INST MAFUNZE, MPUMUZA, INADI, INCWAD	TAXI ASSOCIATION			
12.12		0053566 - 11. QANDA TO PIETERMARITZBUR	G			
			EAST STREET CLINIC RANK – EAST OFF BOO ALIBALELE (LONGMARKET), RETIEF, HOOSE			
		OM: EAST STREET CLINIC RANK – EAST OFI (WANA (EAST), BOOM, PINE, MOSES MABHI	: BOOM (KPC0084) TO QANDA TERMINUS – D DA (EDENDALE) MR7, D1127.	01127 (KPV0065).		
	ALTERNATIVE F NONE RESTRICTION NONE SPECIAL CONE NONE DISPUTES AGA NONE.		TAXI ASSOCIATION			

	<b>transport</b> Department:         Transport         Province of KwaZulu-Natal		GAZETTE LGKZNG22-2019-AUG REGION: ALL
1)	Application Number: APP0115037	2)	Gazette Number: LGKZNG22-2019-AUG
3)	Applicant: YOUGAN MOODLEY ID NO. 7310315077087 Association: COPSVILLE ALLANDALE TAXI ASSOCIATION	4)	Applicant Address: 207 OLYMPIA WAY NORTHDALE PIETERMARITZBURG 3201
5)	Existing Licence Holder: NOT APPLICABLE ID NO. NOT APPLICABLE	6)	Existing Licence Holder Address: NOT APPLICABLE
7)	Type of application: NEW OPERATING LICENCE	8)	Operating Licence Number: LGKZN0403000860
9)	Vehicle Type: MINIBUS	10)	1 X 15 (SEATED) + 0 (STANDING)
11)	Region: UMGUNGUNDLOVU		
12.1	2202KO22068T00053119 - COPSVILLE TO CITY SQUARE. FROM COPESVILLE, GREYTOWN, AQUARIUS, BRIXHAM, MANUEL, KH RETURN AS ABOVE.	IAN ROAD, OLD	GREYTOWN, GREYTOWN ROAD, INTO CHURCH, TO CITY SQUARE.
12.2	22068T22068T00053118 - HANVILLE TO CITY SQUARE (VIA ORIENT H	EIGHTS)	
	INBOUND: FROM HANIVILLE TERMINUS (KPR0150) VIA HANIVILLE, CO AMETHYST, COPESVILLE, GREYTOWN, AQUARIUS, BRIXHAM, MANUK TERMINAL NO.2 – OFF CHURCH (KPC0001).		
	OUTBOUND FROM: FREEDOM SQUARE TERMINAL NO. 2 – OFF CHUR GREYTOWN, KHAN, MANUEL, BRIXHAM, AQUARIUS, GREYTOWN, CO COPESVILLE, HANIVILLE TO HANIVILLE TERMINUS (KPR0150).	CH (KPC0001)V PESVILLE, AME	IA OLD MARKET, MURPHY, CHURCH, GREYTOWN, OLD THYST, SATINSPAR, AMETHYST, ALABASTER, TRIUMPH, LAZARUS,
	ALTERNATIVE ROUTE		
	INBOUND FROM: HANIVILLE TERMINUS (KPR0150) VIA HANIVILLE, CC COPESVILLE, GREYTOWN, AQUARIUS, BRIXHAM, PLYMOUTH, ALLAN NO. 2 – OFF CHURCH (KPC0001).		
	OUTBOUND FROM: FREEDOM SQUARE TERMINAL NO.2 – OFF CHUR OLD, GREYTOWN, ALLANDALE, PLYMOUTH, BRIXHAM, AQUARIUS, GI TRIUMPH, LAZARUS, COPESVILLE, HANIVILLE TO HANIVILLE TERMIN	REŶTOWN, COF	

		<b>transport</b> Department: Transport Province of KwaZulu-Natal		GAZETTE LGKZNG22-2019-AUG REGION: ALL	
1)	Application Num	nber: APP0115043	2)	Gazette Number: LGKZNG22-2019-AUG	
-,	Applicant: SC N ID NO. 83013055 Association: MK		4)	Applicant Address: 151 HESKETH DRIVE HAYFIELD PIETERMARTZBURG 3201	
	Existing Licence ID NO. NOT APP	Bit Holder: NOT APPLICABLE LICABLE	6)	Existing Licence Holder Address: NOT APPLICABLE	
7)	Type of applicat	ion: INCREASE IN CARRYING CAPACITY AND COV	8)	Operating Licence Number: LGKZN0403002697	
9)	Vehicle Type: MI	NIBUS	10)	1 X 21 (SEATED) + 0 (STANDING)	
11)	Region: UMGUN	IGUNDLOVU			
12.1	22068T22068T00	049510 - CHARTER SERVICE			
	FROM APPROVE PASSENGERS E		VINCE OI	F KWAZULU-NATAL ONLY. NO PICKING UP OR SETTING DOWN OF	
12.2	22068T22068T00	049164 - LINCOLN MEADE TO FREEDOM SQUARE PIETERM	ARITZBU	RG	
	INTO DUNSBY R SURREY ROAD, MARKET ROAD 1	OAD INTO GRIMTHORPE ROAD LEFT INTO MURRAY ROAD I INTO BOSCHOFF STREET INTO LONGMARKET STREET LEF TO MARKET ROAD TO FREEDOM SQUARE TERMINUS. OUT!	into hes T into r Bound: F	ORD ROADS ALONG STAMFORD ROAD INTO MCPHRSON ROAD SKETH DRIVE LEFT INTO NEW ENGLAND ROAD RIGHT INTO ETIEF STREET LEFT INTO CHURCH STREET LEFT INTO OLD ROM FREEDOM SQUARE TERMINUS RIGHT INTO LONGMARKET OUTE TO POINT OF ORIGIN AT LINCOLN MEADE TERMINUS.	
12.3	22068T22068T00	049165 - MKHONDENI TO FREEDOM SQUARE PIETERMARIT	ZBURG		
	INBOUND: FROM ORIGIN AT MKHONDENI TERMINUS AT CORNER OF SHORTS RETREAT AND LESTER BROWN ROADS INTO SHORTS RETREATS ROAD LEFT INTO PORTLAND ROAD, LEFT INTO CB DOWNS ROAD RIGHT INTO MARKET ROAD INTO NJ LEFT INTO DURBAN ROAD, INTO COMMERCIAL ROAD, RIGHTINTO LONGMARKET STREET, LEFT INTO RETEIF STREET, LEFT INTO CHURCH STREET, LEFT INTO OLD MARKET STREET TO FREEDOM SQUARE TERMINUS. ALTERNATIVE INBOUND: SAME AS ABOVE TO NJ, TO CHURCH STREET GREYTOWN ROAD OFF RAMPLEFT INTO CHURCH STREET LEFT INTO OLD MARKET STREET TO FREEDOM SQUARE TERMINUS. OUTBOUND: FROM FREEDOM SQUARE TERMINUS INTO ARCHBELL STREET, LEFT INTOLOOP STREET, RIGHT INTO COMMERCIAL STREET, INTO DURBAN ROAD, LEFT INTO BLACKBURROW ROAD RIGHT INTO HESKETH DRIVE, RIGHT INTO FOXON ROAD, LEFT INTO VARLEY ROAD, RIGHT INTO				
		LEFT INTO CB DOWNES ROAD, RIGHT INTO PORTLAND RO "S RETREAT AND LESTER BROWN ROADS.	AD, RIGH	IT INTO SHORTS RETREATS ROAD TO MKHONDENI TERMINUS AT	
12.4	22068T20018300	049166 - LYNFIELD PARK TO FREEDOM SQUARE PIETERMA	RITZBUF	2G	
	COMMERCIAL RO TERMINUS AT FE FREEDOM SQUA	OAD LEFT INTO LONGMARKET STREET, LEFT INTO RETIEF REEDOM SQUARE.	STREET	EFT INTO MARKET STREET LEFT INTO NS DURBAN ROAD INTO LEFT INTO CHURCH STREET LEFT INTO OLD MARKET STREET TO OUTBOUND: FROM TERMINUS AT COMMERCIAL ROAD, INTO DURBAN ROAD, INTO NS, LEFT INTO IUS AT LYNFIELD PARK.	

		<b>transport</b> Department: Transport Province of KwaZulu-Natal		GAZETTE LGKZNG22-2019-AUG REGION: ALL
1)	Application Num	<b>ber:</b> APP0115051	2)	Gazette Number: LGKZNG22-2019-AUG
3)	Applicant: DJ G/ ID NO. 50040852 Association: NC	38084	4)	Applicant Address: 3221 NCATHA ROAD IMBALI PIETERMARTZBURG KWA-ZULU NATAL 3201
5)	Existing Licence ID NO. NOT APP	• Holder: NOT APPLICABLE LICABLE	6)	Existing Licence Holder Address: NOT APPLICABLE
7)	Type of applicat	ion: NEW OPERATING LICENCE	8)	Operating Licence Number: NOTAVAILABLE
9)	Vehicle Type: OT	THER	10)	1 X 15 (SEATED) + 0 (STANDING)
11)	Region: UMGUN	IGUNDLOVU		
12.1	3221 NGCEDE R START AT3221 N EKUTHULENI RC GO STRAIGHT T NGCWE ROAD, T CHILDREN IN TH STRAIGHT, TURI CHILD, IN ADDRI 1 CHILD IN ADDR 1 CHILD IN ADDR TURN RIGHT WE MKHUHLA ROAD STRAIGHT TURN SKHUMBUZO NG WESTGARTH RC FYNN CRESCEN PENTRICH ROAD STATION, TURN STREET. GO STT AT PRINCE ALFF 5 CHILDREN AT. DROP 2 CHILDREN	AD TURN LEFT WITH Q7 TURN RIGHT Q7 GO STRA O PHEZULU ROAD TURN LEFT TO NOZULU ROAD. T URN LEFT TO THENDELE ROAD, TURN RIGHT NKW IESE ADDRESSES AT2787 AND 2777 NKONJANI RO/ N LEFT MBABALA ROAD PICK UP1 CHILD IN THIS AL ESS L-987 NDLULAMITHI ROAD BACK TO MBABALA SESS 1645 MLAHLANKOSI ROAD, GO STRAIGHT TUF HELEBHELE ROAD, TURN LEFT TO SIKALE ROAD, CO, PICK UP 1 CHILD AT L138 MKHUHLA ROAD, GO ST I LEFT WITH THIYERD, TURN RIGHT VIMBUKHALOR SWENYA ROAD. GO STRAIGHT PASS ARCHIE GUME JAD, TURN RIGHT TO WOLSELEY ROAD, TURN LEFT T, PICK UP 1 CHILD AT 8 HENRY FYNN. TURN LEFT T, DICK UP 1 CHILD AT8 HENRY FYNN. TURN LEFT ALSTON CHILD AT8 HENRY FYNN. TURN CHILD AT8 HENRY FYNN. TURN LEFT T, DICK TURN TURN CHILD AT8 HENRY FYNN. TURN CHILD AT8 HENR	IGHT WITH 17 TUI IURN RIGHT TO S IAZI ROAD, TURN AD, TURN RIGHT DDRESS: 1984 MB ROAD TURN RIGH RN LEFT TO MDLE GO STRAIGHT TO MILTURN RIGH D, PICK 2 CHILDF IDE ROAD, GO ST ID WHITE ROAD. GHT GEERE STR IURN LEFT MANC I LEFT TO RETIEF AIGHT TURN LEFT GHT TO MASUKW	GHT WITH NGCEDE ROAD, TURN LEFT NGCWE ROAD TURN RIGHT RN RIGHT Q3O PICK UP 1 CHILD IN THIS ADDRESS: 986 PHASE 4 AMELA DRIVE, TURN LEFT TO EKUTHULENI ROAD, TURN RIGHT TO RIGHT TO NTINGINONO ROAD, TURN LEFT TO NKONJANI, PICK2 TO NKANKANE ROAD, TURN LEFT TO SINKWAZI ROAD, GO ABALA ROAD, TURN RIGHT TO NDLULAMITHI ROAD, PICK UP 1 HT SINKWAZI ROAD, TURN LEFT TO MLAHLANKOSI ROAD, PICK UP 1 HT SINKWAZI ROAD, TURN LEFT TO MLAHLANKOSI ROAD, PICK UP 1 GHT TO SIBHUBHU ROAD, TURN RIGH TO MBABAZANE ROAD MTHOMBOTHI ROAD, TURN LEFT TO MUBU ROAD, TURN LEFT TO GHT TO SIBHUBHU ROAD, TURN RIGH TO MBABAZANE ROAD GO REN, ALL 62 VIMBUKHALORD GO STRAIGHT TURN LEFT TO ALL 62 VIMBUKHALORD GO STRAIGHT TURN LEFT TO HENRY GO STRAIGHT TURN LEFT TO TRELAWNEY ROAD. TURN RIGHT AT DAD, TURN RIGHT TO WANDERS CRESCENT TURN LEFT TO HENRY GO STRAIGHT TURN LEFT TO MILLER STREET, TURN RIGHT TO BULWER DR STREET, TURN LEFT TO MILLER STREET, TURN RIGHT TO BULWER DR STREET, TURN LEFT TO PRINCE ALFRED STREET, DROF CHILD 'STREET, GO STRAIGHT TURN RIGHT TURN LEFT BOOM STREET ANE STREET TURN LEFT A DR CHOTA MOTALA ROAD, TURN LEFT ANE STREET TURN LEFT A DR CHOTA MOTALA ROAD, TURN LEFT ANE STREET TURN LEFT A DR CHOTA MOTALA ROAD, TURN LEFT ANE STREET TURN LEFT A DR CHOTA MOTALA ROAD, TURN LEFT

		<b>transport</b> Department: Transport Province of KwaZulu-Natal		GAZETTE LGKZNG22-2019-AUG REGION: ALL
1)	Application Nur	nber: APP0115054	2)	Gazette Number: LGKZNG22-2019-AUG
3)	Applicant: TRAN ID NO. 2015/443 Association: NC		4)	Applicant Address: P.O BOX 454 SCOTTSBURG
				4180
5)	Existing Licence ID NO. NOT APF	e Holder: NOT APPLICABLE PLICABLE	6)	Existing Licence Holder Address: NOT APPLICABLE
7)	Type of applicat	ion: NEW OPERATING LICENCE	8)	Operating Licence Number: NOTAVAILABLE
9)	Vehicle Type: O	THER	10)	1 X 16 (SEATED) + 0 (STANDING)
11)	Region: UGU-O	GWINI		
12.1	4513 WARD 14 A DEPART FROM I PICKING UP SCI CELE WARD AN AND THEN PRO DROP-OFF AT S TO CONVENT R PICK UP SCHOL TO P1-97 MAIN B SCHOLARS AT F PRIMARY SCHO TO AMAHLONG TO DROP SCHO DROP OFF THEI AFTER DROPPIN BE PICKED FRO	HOLARS AT THE PASSENGER STOPS ALONG THE R. D AMANDAWE WARD 17 AND TURN RIGHT TO PIGG CEED TO P3 MAIN ROAD TOWARDS SCOTTSBURG T COTTSBURG HIGH AND PRIMARY SCHOOLS. PROCI DAD AND DROP AT ST. FRANCIS PRIMARY. DRIVE E RAS RESIDING AT SCOTTSBURG AND PARK RYNE F ROAD TOWARDS UMZINTO CBD AND DROP SCHOLA COSEVILLE SECONDARY SCHOOL AND TURN TO MA OLS. DRIVE BACK SAME ROUTE TO DROP SCHOLAF VA WARD L6 AND DROP OFF SCHOLARS AT UMKON LARS NAIDOO VILLE PRIMARY SCHOOL SCHOLARS R HOMES.	OAD TOWARDS S MAIN ROAD AT A URN LEFT TO BR EED TO TURN RIG ACK THE SAME I RESIDENTIAL ARE RS AT UMZINTO. IN ROAD TO TRA RS AT THEIR HOM MAAS SECONDAR NEXT TO NO FRE D PARK AT HOME D JARK AT HOME DURBAN OR ANY	D PICK UP AT DUDUDU MSAHWENI TRAVEL DOWN #7 ROAD SCOTTSBURG. PROCEED ON #71 ROAD PICK UP SCHOLARS AT KWA MANDAWE TO PICK UP SCHOLARS ON PASSENGER BUS STOPS MAM-FISCHER STREET AND TURN RIGHT TO GALLOWAY ROAD AND GHT #3 AND DRIVE ALONG TOWARDS PARK RYNIE AND TURN LEFT ROUTE TO DROP SCHOLARS AT THEIR STOPS TO THEIR HOMES. EAS FROM HOUSE TO HOUSE ON VARIOUS ROADS AND PROCEED SECONDARY PROCEED TO CENTENARY ROAD TO DROP INSPORT SCHOLARS ON ST. PATRICK'S PRIMARY AND UMZINTO MES PICK UP SCHOLARS ON P192 AT AMANDAWE AND PROCEED EWAY DRIVE BACK PICKING UP SCHOLARS FROM SCHOOLS AND IN AMANDAWE UNTIL THE FOLLOWING DAY SCHOLARS WILL ALSC OTHER CITY OR TOWN ALONG N AND N3 HIGHWAY (BOTH NORTH DTHE KZN PROVINCE.

		<b>transport</b> Department: Transport Province of KwaZulu-Natal		GAZETTE LGKZNG22-2019-AUG REGION: ALL
1)	Application Nun	nber: APP0115058	2)	Gazette Number: LGKZNG22-2019-AUG
3)	Applicant: IGM I ID NO. 62081902 Association: UN		4)	Applicant Address: P O BOX 141 HIMEVILLE 3256
5)	Existing Licence ID NO. NOT APP	e Holder: NOT APPLICABLE PLICABLE	6)	Existing Licence Holder Address: NOT APPLICABLE
7)	Type of applicat	ion: NEW OPERATING LICENCE	8)	Operating Licence Number: LGKZN0503000282
9)	Vehicle Type: M	INIBUS	10)	1 X 15 (SEATED) + 0 (STANDING)
11)	Region: SISONK	KE		
12.1	2202B92202B900	0137030 - MQATSHENI – UNDERBERG.		
	INBOUND:UNDE	RBERG LOAD AT MQATSHENI LOCATION JOIN 193	3,D1243 TURN RIGI	HT P346,P27-2,P126 TURN LEFT MR7 TO TAXI RANK.
	OUTBOUND FRO	DM: MQATSHENI LOAD AT TAXI RANK TURN RIGHT	MR7, TURN RIGHT	TO P126,P27-2,P346 TURN LEFT TO D1243,L933.
12.2	2202B92202CW1	0137040 - LOTENI - IMPENDLE.		
		INBOUND FROM: IMPENDLE ROUTE: D1243, D2150, P346 ,P27, D1357, D363, P127, P130 LOAD FROM LOTENI LOCATION, NHLAMBAMASOKA, NKANGALA, STEPMORE, TURN LEFT TO THUNZI & PROCEED TO IMPENDLE TAXI RANK.		
	OUTBOUND			
	FROM P130, P12 TO LOTENI OFF-		ROM IMPENDLE TAX	XI RANK TURN RIGHT TO P127, TURN RIGHT TO P346 & PROCEED

		<b>transport</b> Department: Transport <b>Province of KwaZulu-Natal</b>		GAZETTE LGKZNG22-2019-AUG REGION: ALL
1)	Application Num	<b>ber:</b> APP0115103	2)	Gazette Number: LGKZNG22-2019-AUG
3)	Applicant: BE MI ID NO. 73031454 Association: UM		4)	Applicant Address: 1014 VICTORIAEMBANKMENT 1014 ARNLEY COURT DURBAN
				4001
5)	Existing Licence ID NO. NOT APP	Holder: NOT APPLICABLE LICABLE	6)	Existing Licence Holder Address: NOT APPLICABLE
7)	Type of applicat	ion: NEW OPERATING LICENCE	8)	Operating Licence Number: LGKZN1303000567
9)	Vehicle Type: MI	NIBUS	10)	1 X 15 (SEATED) + 0 (STANDING)
11)	Region: DURBA	N CENTRAL		
12.1	FORWARD JOUR		WARWICK AVEN	IUE, RIGHT INTO ALICE STREET, LEFT INTO ALBERT STREET, INTO TURN.
12.2	2206LS239J9B00	047550 - DURBAN CBD TO MARKET ROAD (WARWICI	K)	
	RETURN JOURN	EY		
	RUSSEL STREET			SOLDIERS WAY, RIGHT INTO QUEEN STREET, RIGHT INTO GHT INTO ALICE STREET, RIGHT INTO MARKET ROAD, AND
12.3	239L0C239J9B00	047552 - OLD NORTH COAST ROAD TO MARKET ROA	٩D	
	RETURN JOURN	EY		
	OLD NORTH COAST ROAD, LEFT INTO NORTH COAST ROAD, INTO UMGENI ROAD, INTO SOLDIERS WAY, RIGHT INTO QUEEN STREET, RIGHT INTO RUSSEL STREET, LEFT INTO LEOPOLD STREET, RIGHT INTO WARWICK AVENUE RIGHT INTO ALICE STREET, RIGHT INTO MARKET ROAD, AND PROCEED TO THE TAXI RANK ON MARKET ROAD.			
12.4	239J9B239L0C00	047553 - MARKET ROAD TO OLD NORTH COAST ROA	4D	
	FOWARD JOURN	IEY		
		FROAD, RIGHT INTO LEOPOLD STREET, RIGHT INTO DAD, INTO NORTH COAST ROAD, RIGHT INTO OLD N		NUE, RIGHT INTO ALICE STREET, LEFT INTO ALBERT STREET, OAD AND RETURN.

		transport		GAZETTE		
2		Department:				
		Transport		REGION: ALL		
	AND STATISTICS	Province of KwaZulu-Natal		REGION. ALL		
1)	Application Nu	<b>mber:</b> APP0115109	2)	Gazette Number: LGKZNG22-2019-AUG		
3)	Applicant: EN K ID NO. 7603036		4)	Applicant Address: P.O. BOX 9202		
		ANDINI-SUNDUMBILI AND TUGELA TAXI O.A		SUNDUMBILI KWA ZULU NATAL		
				4491		
5)		e Holder: NOT APPLICABLE	6)	Existing Licence Holder Address:		
	ID NO. NOT API	PLICABLE		NOT APPLICABLE		
7)	Type of applica	tion: NEW OPERATING LICENCE	8)	Operating Licence Number: LKNKZN0144463		
9)	Vehicle Type: M		-, 10)	1 X 9-16 (SEATED) + 0 (STANDING)		
11)	Region: ILEMBE	1				
12.1	FROM MANDINI	10047487 - MANDINI TAXI RANK TO MELMOTH TAXI RANK TAXI RANK USE THE OUTWARD ROUTES AS STATED IN F RIGHT INTO VICTORIA STREET AND THEN TURN LEFT INT	ROUTE2 AB	OVE THEN ALONG R66/ R34 MELMOTH BECOMING PIET RETIEF H TAXI RANK.		
		H TAXI RANK TURN RIGHT INTO VICTORIA STREET AND L O THE STARTING POINT USING THE SAME FORWARD RO		HET RETIEF STREET BECOMING R66 PROCEED ALONG		
12.2	FROM MANDINI	0047489 - MANDINI TAXI RANK TO ULUNDI TAXI RANK TAXI RANK USE THE OUTWARD ROUTES AS STATED IN F HIGHWAY IN ULUNDI TURN RIGHT INTO PRINCESS MAGC		OVE THEN ALONG R66/ R34 BECOMING R66 WHICH CHANGES INTO T THEN LEFT INTO ULUNDI TAXI RANK.		
			ET THEN LE	FT INTO KING DINIZULU HIGHWAY BECOMING R66 THEN DRIVE		
12.3	2206WA22071T1	10047514 - MANDINI TO ESHOWE				
	FROM MANDINI TAXI RANK TURN LEFT INTO ROAD NO.P459 BECOMING WHITE STREET AT ISITHEBE WHICH ALSO CHANGES INTO ROAD NO.P265, PROCEED ALONG AND TURN LEFT AND JOIN R102. TURN LEFT AND PROCEED ALONG R66, TURN LEFT INTO ROAD NO.P323 BECOMING JOHN ROSS HIGHWAY THEN RIGHT INTO OSBORNE ROAD AND INTO A ROAD WHICH LEADS TO ESHOWE TAXI RANK.					
		ROUTE: TAXI RANK TURN RIGHT INTO ROAD NO459 TURN LEFT I TURN LEFT INTO R102 THEN DRIVE ALONG AS STATED A				
	DRIVE ALONG F AND PROCEED	ALTERNATIVELY: DRIVE ALONG ROAD NO.258 AND TURN LEFT INTO N2 FREE WAY THEN LEFT INTO R66 ESHOWE DIRECTION AND PROCEED ALONG R66 THEN LEFT TURN INTO KANGELA ROAD AND LEFT TURN IN TO MANGOSUTHU BUTHELEZI DRIVE AND LEFT INTO OSBORNE ROAD THEN RIGHT INTO A ROAD WHICH LEADS TO ESHOWE TAXI RANK.				
	BACKWARDS U	: TAXI RANK TURN LEFT INTO MAIN ROAD THEN RIGHT IN SING THE SAME FORWARD ROUTE OR FROM JOHN ROSS	S HIGHWAY	OSS HIGHWAY BECOMING ROAD NO.1823 AND THEN DRIVE PROCEED INTO OSBORNE ROAD, THEN RIGHT INTO TO F66 AND DRIVE BACKWARDS USING THE SAME FORWARD		
12.4	FROM MANDINI	00047515 - UNIVERSITY PARK TO REKENS/ISITHEBE, SUN TAXI RANK DRIVE ALONG AS DETAILED IN ROUTE2 ABON DRIVE ALONG ALL THE MAIN STREETS SUCH AS YELLOW	/E THEN AT	ISITHEBE TURN LEFT INTO BLUE STREET THEN GO ALONG GREEN		
	SAME FORWAR	UPON PICK-UP POINTS IN ISITHEBE INDUSTRIAL AREA D D ROUTE.		G ALL MAIN STREETS BACK TO THE STARTING POINT USING THE		
12.5	FROM MANDINI ALONG N2 FREI TURN LEFT INT	2206WA2206W900047516 - MANDINI TAXI RANK TO MTUBATUBA TAXI RANK FROM MANDINI TAXI RANK USE THE OUTWARD ROUTES MENTIONED IN ROUTE 2 ABOVE THEN ALONG ROAD NO. 258 TURN LEFT AND PROCEED ALONG N2 FREE WAY. DRIVE ALONG N2 AND AFTER PASSING KWAMSANE TOWNSHIP TURN RIGHT INTO ROAD NO. P237/ R618 PROCEED ALONG THEN TURN LEFT INTO RIVERVIEW ROAD AND THEN RIGHT INTO INYATHI ROAD RIGHT AGAIN INTO INKOSI MTUBATUBA ROAD THEN PROCEED STRAIGHT TO THE TAXI RANK.				
	RETURN ROUTH FROM MTUBAT THE SAME FOR	UBA TAXI RANK DRIVE ALONG INKOSI MTUBATUBA ROAD	THE TURN	LEFT INTO INYATHI ROAD AND THEN DRIVE BACKWARDS USING		
12.6	2206WA2206W9	00047517 - MANDINI TAXI RANK TO NONGOMA				
	BECOMING KIN	TAXI RANK USE THE OUTWARDS ROUTES AS STATED IN G DINIZULU HIGHWAY IN ULUNDI WHICH CHANGES BACK DMA STILL ALONG THE SAME ROUTE TURN LEFT INTO NO	TO R66 AF	TER PASSING ULUNDI,		
	REVERSE ROU	TE.				
	FROM NONGOMA TAXI RANK TURN RIGHT INTO R66 THEN PROCEED STRAIGHT TO THE STARTING POINT USING THE SAME FORWARD ROUTE.					

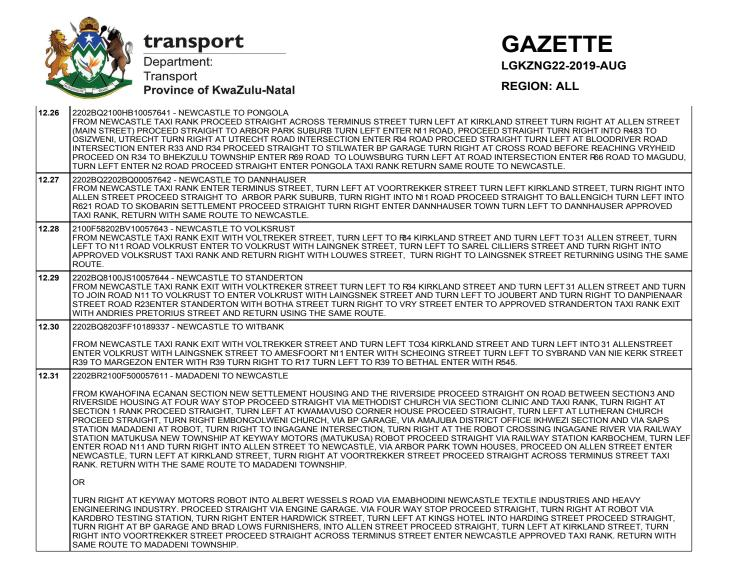
		<b>transport</b> Department: Transport <b>Province of KwaZulu-Natal</b>	GAZETTE LGKZNG22-2019-AUG REGION: ALL
12.7	2206WA2202H1	10047518 - MANDINI TO EMPANGENI	
	NO.P459 BECO BECOMES GRA	MING WHITE STREET AT ISITHEBE AND PROCEEL NTHAM HIGHWAY THEN TURN RIGHT TOWARDS	THEN JOIN ROAD NO.258 TOWARDS R102 NORTHWARDS OR DRIVE ALONG ROAD ALONG AS DETAILED ABOVE IN ROUTE2 TOWARDS R102,AT EMPANGENI R102 FOURTH AVENUE CIRCLE THEN LEFT AND DRIVE ALONG TANNER ROAD THEN RIGHT AND FINALLY LEFT INTO A LONG DISTANCE TAXI RANK.
	REVERSE ROU	TE.	
		ENI TAXI RANK JOIN TANNER ROAD THEN TURN RD ROUTE TO DRIVE BACK TO THE STARTING PO	LEFT AND DRIVE INTO FOURTH AVENUE CIRCLE AND PROCEED ALONG 1802, USE THE NT.
12.8	FROM MANDIN		AXI RANK GHT FROM MANDINI ROBOT, TURN LEFT INTO R02 (N2), TURN RIGHT USING TANNER HE RANK, BACK TO MANDINI USING THE SAME ROUTE
12.9	2206WA1205GJ	10047523 - MANDINI TO STANGER	
		GER TURN RIGHT INTO LINK STREET AND RIGH	DETAILED IN ROUTE1 ABOVE THEN AT AN INTERSECTION OF R102 AND BLYTHEDALE FAGAIN JOINING BALCOMB STREET THEN LEFT INTO STANGER TAXI RANK. RETURN
12.10	FROM MANDIN	10047527 - MANDINI TAXI RANK TO MKUZE TAXI R I TAXI RANK MAKE USE OF OUTWARDS ROUTES / BOVE AND ARRIVE AT MKUZE TAXI RANK.	ANK IS DETAILED IN ROUTES8 & 9 ABOVE, THEN ALONG R102 PROCEED ALONG AS STATED
12.11	FROM MANDIN TURN LEFT INT BLYTHEDALE E LEFT INTO M4, ROAD. PROCEE SMITH STREET	O ROAD NO.258 THEN PROCEED ONTO AN ON RA EACH DRIVE ALONG R74 AND THEN JOIN INTO NO THEN PROCEED TOWARDS THE CITY CENTRE AL ED ALONG AND TURN RIGHT INTO LEOPOLD STRE	RANK D FROM THE RANK THEN TURN RIGHT INTO ROAD NO.7459, DRIVE ALONG THEN MP TO RI02, TURN LEFT SOUTHWARDS ALONG R102.AT STANGER TURN LEFT INTO FREEWAY. PROCEED ALONG Nº FREEWAY AND TURN LEFT AT UMHLANGA INTO M1 ONG M4 AND TURN RIGHT INTO M17W ARGYLE ROAD THEN LEFT INTO R102 UMGENI IET THEN LEFT MARKET ROAD AND THEN JOIN WILLIAMS ROAD. TURN RIGHT INTO O ALICE STREET AND THEN LEFT INTO ALBERT STREET AND PARK ON THE RIGHT
	CLOETE JUNCT PROCEED ALO	I TAXI RANK PROCEED AS STATED ABOVE IN ROL FION TURN LEFT INTO N3 TOWARDS EAST THEN J	ITE1.ALONG ROAD NO.258 TURN RIGHT INTO N2 FREEWAY DRIVE ALONG AND AT E.B. OIN OLD DUTCH ROAD BECOMING ALICE STREET THEN RIGHT INTO MARKET ROAD FION THEN PROCEED ALONG WILLIAMS ROAD AND TURN RIGHT INTO SMIT STREET
		R'S CENTRE TAXI RANK EITHER RIGHT INTO UMO	ENI ROAD TURN RIGHT INTO LEOPOLD STREET AND JOIN CANONGATE ROAD THEN S USING THE SAME FORWARD ROUTE AS STATED ABOVE OR DRIVE ALONG UMGENI

FROM TEACHER'S CENTRE TAXI RANK EITHER RIGHT INTO UMGENI ROAD TURN RIGHT INTO LEOPOLD STREET AND JOIN CANONGATE ROAD THEN PROCEED STRAIGHT INTO N3 FREEWAY AND DRIVE BACKWARDS USING THE SAME FORWARD ROUTE AS STATED ABOVE OR DRIVE ALONG UMGENI ROAD THEN PROCEED AS STATED IN THE FORWARD ROUTE ABOVE.

		<b>transport</b> Department: Transport		GAZETTE LGKZNG22-2019-AUG
	ALSOURCE SAUF	Province of KwaZulu-Natal		REGION: ALL
1) 3)	Applicant: ZT M ID NO. 70052855		2) 4)	Gazette Number: LGKZNG22-2019-AUG Applicant Address: P.O BOX 1674 NEWCASTLE KWAZULU-NATAL 2940
5)	Existing Licence ID NO. NOT APP	∋ Holder: NOT APPLICABLE 'LICABLE	6)	Existing Licence Holder Address: NOT APPLICABLE
7) 9) 11)	Type of applicat Vehicle Type: M Region: AMAJU		8) 10)	<b>Operating Licence Number</b> : LGKZN0103000534 1 X 15 (SEATED) + 0 (STANDING)
12.1	FROM KWAHOF RIVERSIDE HOU SECTION 1 RAN PROCEED STRA STATION MADAI NEW TOWNSHIF AND TURN RIGH LEFT AT KIRKLA SAME ROUTE TT TEXTILE INDUST RIGHT AT ROBC PROCEED STRA STREET, TURN F	SING AT FOUR WAY STOP PROCEED STRAIGHT V K PROCEED STRAIGHT TURN LEFT AT KWAMAVUS JGHT TURN RIGHT AT EMBONGOLWENI CHURCH, DENI AT ROBOT TURN RIGHT TO INGAGANE INTER AT KEYWAY MOTORS (MASTUKUSA) ROBOT PRO IT INTO ALLEN STREET TO NEWCASTLE, VIA ARBO ND STREET.TURN RIGHT AT VOORTREKKER STRE D MADADENI TOWNSHIP.TURN RIGHT AT KEYWAY (RIES AND HEAVY ENGINEERING INDUSTRY), PRO IT VIA KARDBRO TESTING STATION, TURN RIGHT E JGHT.TURN RIGHT AT BP GARAGE AND BRADROW	AND THE RIVERS (IA METHODIST CH SO CORNER HOUS VIA BP GARAGE VIX VIA BP GARAGE VIX VIA BP GARAGE VIX VICEED STRAIGHT IR PARK TOWN HO EET PROCEED STR MOTORS ROBOT CEED STRAIGHT E INTER HARDWICK VS FURTHERS.INT	IDE PROCEED STRAIGHT ON ROAD BETWEEN SECTION3 AND URCH VIA SECTIONI CLINIC AND TAXI RANK, TURN RIGHT AT E PROCEED STRAIGHT TURN LEFT AT LUTHERAN CHURCH A AMAJUBA DISTRICT OFFICE IKHWEZI SECTION AND VIA SAPS IGHT AT THE ROBOT CROSSING INGAGANE RIVER VIA MATUKUSA VIA RAILWAY STATION KARBOCHEM, TURN LEFT ENTER ROAD NI USES, PROCEED ON ALLEN STREET ENTER NEWCASTLE, TURN VAIGHT ACROSS TERMINUS STREET TAXI RANK RETURN WITH INTO ALBERT WESSWLS ROAD VIA EMABHODINI(NEWCASLE SIGEN GARGE VIA FOUR WAY STOP PROCEED STRAIGHT, TURN STREET, TURN LEFT AT KINGS HOTEL INTO HARDING STREET D ALLEN STREET PROCEED STRAIGHT, TURN LEFT AT KIRKLANDS SRMINUS STREET ENTER NEWCASTLE APPROVED TAXI RANK
12.2	FROM KWABES' AND 5), VIA WAL MAGISTRATES ( RAILWAY STATI STATION/NEWC STREET ENTER (ISCOR PTY LTC RIGHT AT T-JUN PROCEED ON R RIGHT TO INGAI LEFT ENTER RC NEWCASTLE, TI	L TO WALL SHOP, VIA SURGERY, VIA EZINCWADIN DFFICE, VIA POLICE STATION, TURN RIGHT AT ING DN, VIA KARBOCHEM, TURN LEFT OR ENTER N1 R ASTLE HIGH SCHOOL, TURN LEFT AT KIRKLAND S' APPROVED NEWCASTLE TAXI RANK. RETURN WIT ), TURN OFF. TURN LEFT AT EMATSHENI AMHLOP (TION, TURN LEFT AT ROBOT BEER WHOLESALE, OAD, VIA SECTION 5, AMAJUBA COLLEGE, MAGIST GANE INTERSECTION 5, AMAJUBA COLLEGE, MAGIST GANE INTERSECTION. AT KEWWAY MOTORS (MAT AD 11 AND TURN RIGHT INTO ALLEN STREET TO N	SINI, RIGHT AT RO. NI, VIA MAZIBUYE T AGGANE INTERSEC COAD, TURN RIGHT TREET, TURN RIGHT TREET, TURN RIGHT THE AROUTE T HE PROCEED STR , ENTER ROAD BE TRATES OFFICE AM 'UKUSA) ROBOT PI VEWCASTLE. VIA A VOORTREKKER ST	AD INTERSECTION, RIGHT AT ZENZELE T-JUNCTION (BETWEEN TESTING STATION, LEFT OF RIGHT VIA AMAJUBA COLLEGE, VIA CTION AND ROBOT. AT KEYWAY MOORS PROCEED STRAIGHT VIA AT ALLEN STREET, VIA ARBOR PARK, POLICE HT AT VOORTREKKER STREET PROCEED ACROSS TERMINUS O MADADENI TOWNSHIP OR FROM BESTER STOP T-DISJUNCTION VAIGHT VIA OLD KZT DEPOT, VIA WORLD OF PRAISE CHURCH, TURN TWEEN SECTION PROCEED TO INGAGANE T-JUNCTION, TURN ROCEED STATION PROCEED TO INGAGANE T-JUNCTION, TURN ROCEED STATIGHT VIA RAILWAY STATION KARBOCHEM, TURN RBOR PARK TOWN HOUSES, PROCEED ON ALLEN STREET ENTER IREET PROCEED ACROSS TERMINUS STREET ENTER APPROVED
12.3	FROM N SECTIO CLINIC OR RIGH JUNIOR PRIMAR VIRGINIA SUPER TURN RIGHT EN CROSS-OVER IN TEXTILE INDUST STREET, TURN	T. TURN RIGHT ENTER M SECTION. TURN RIGHT A Y, TURN RIGHT ENTER L SECTION STRAIGHT TUR MARKET, VIA MADADENI LIGHT INDUSTRIES, VIA TER MAIN ROAD P483 FROM NEWCASTLE TO OSIZ IGAGANE RIVER TURN LEFT AT KEYWAY MOTORS RIES EMABHODINI TO NEWCASTLE VIA PROTECT	P SECTION ENTER AT ROAD INTERSE IN LEFT ON ROAD BINDA HARDWARE ZWENI, BUFFALO F B ROBOT INTO ASI ION SERVICE TUR	ROAD FROM PI STOP, VIA POST BOX, TURN LEFT AT STAFFORD CTION VIA DEDANGIFUNDE HIGH SCHOOL, TURN LEFT MUZIKAYISE BETWEEN SECTION? AND SECTION 6 TO MADADENI BREWERY VIA E MOYOMUHLE TAXI RANK AND COMMUNITY CENTRE. AT ROBOT 'LATS AND UTRECHT TO NEWCASTLE AT INGAGANE ROBOT PHEPHE ROAD ENTER ALBERT WESSELS ROAD. VIA LIGHT AND IN RIGHT ALLEN STREET PROCEED TURN LEFT AT KIRKLAND IREET, ENTER APPROVED NEWCASTLE TAXI RANK. RETURN WITH
12.4	FROM R-SECTIC ZENZELE SHOP AMAJUBA TECH SERVICE, TURN ASIPHEPHE RO/ ALTERNATIVE R FROM EGESINI TURN LEFT AT L MADADENI HOS TURN LEFT, EN STATION, TURN TURN RIGHT, EN	PING COMPLEX, VIA MADADENI HOSPITAL, TURN F NOLOGY CENTRE, TURN LEFT ENTER SECTION2, LEFT AT INGAGANE INTERSECTION ROBOT ROAD AD, PROCEED STRAIGHT ENTER ALBERT WESSEL: OUTE SECTION 7 R VIA KHULAKAHLE CRÈCHE, VIA MCEB POST OFFICE BOX, TURN LEFT AT HOUSE 1597, TI PITAL, TURN RIGHT AT ROAD INTERSECTION, VIA TER SECTION 2 ROAD, VIA AMAJUBA COLLEGE, VIA RIGHT AT ASIPHEPHE ROAD, ENTER ALBERT WES	RIGHT AT INTERSE VIA AMAJUBA COL JA83, VIA MATUKUJ S ROAD, VIA EMAE 30WOLWAZI PRIM/ URN RIGHT AT MA CRIPPLE CENTRE A MAGISTRATES O SSELS ROAD, VIA / LEFT AT KIRKLAN	ARY SCHOOL, TURN RIGHT AT MCEBOWOLWAZI PRIMARY SCHOOL, ZULU HIGH SCHOOL, TURN LEFT AT ZENZELE SUPERMARKET, VIA , VIA EDUCATION CIRCUIT OFFICE, VIA AMAJUBA TECHNOLOGY, IFFICE AND SAPS STATION, PROCEED STRAIGHT, VIA IKHWEZI AMABHODINI PROCEED STRAIGHT, VIA PROTECTION SERVICES, D STREET, TURN RIGHT AT VOORTREKKER STREET, PROCEED
12.5	LISTER FARM/SI RIVER/BUTHELE MKHULUKHULU TURN LEFT AT L ENTERPRISE, TI MATERIAL SUPP NEWCASTLE TO ALBERT WESSE RIGHT INTO ALL ACROSS STREE	ZI SHOP 1087, VIA HLONIPHANI REST ON THE RIG STORE, TURN RIGHT AT KUSAKUSA/SOMETHING J OKOTHWAYO BRICK BLOCKS, TURN RIGHT AT EKI JRN RIGHT AT MADADENI BREWERY VIA VIRGINIA VLY STORE, STRAIGHT MOYOMUHLE TAXI RANK VI OSIZWENI UTRECHT- STRAIGHT ACROSS INGAG/ LS DRIVE OR STRAIGHT, VIA RAILWAY STATION K	LE PRIMARY, VIA F HT, ENTER P1 SEC XM SECTION, VIA I HAMDUZE LIQUOR SUPERMARKET, V IA COMMUNITY CE ANE RIVER ROBOT ARBOCHEM OFF-F	AMILY PACK STORE, TURN RIGHT STRAIGHT, ACROSS THE THEKU CTION (MTN ARIAL) BUHLEBOMSHADO SHOP, TURN LEFT AT EYAKHO COMPLEX GO STRAIGHT VIA EKUPHAKAMENI STORE, STORE L SECTION, VIA MADODA BUTCHERY AND CAFÉ VIA MADADENI LIGHT TEXTILE INDUSTRIES, VIA BINDA BUILDING INTRE. AT ROBOT TURN RIGHT ENTER MAIN ROAD FROM TO THE NEXT ROBOT VIA KEYWAY MOTORS, RETURN RIGHT TO VAMP, TURN LEFT ENTER N11 ABOUT 1 KILOMETER DRIVE TURN ET) TURN LEFT AT KIRKLAND STREET, TURN RIGHT AND DRIVE
.2.0	FROM MADADEI		IS WITHIN MADAD	ENI TOWNSHIP. PICK AND DROP TO AND FROM AND TURN TO

	24	4	<b>•••</b>
- Me		transport	GAZETTE
A		Department: Transport	LGKZNG22-2019-AUG
	STATUTE SALVE	Province of KwaZulu-Nata	al REGION: ALL
12.7	FROM TAXI RAI STREET, PROCI TURN RIGHT IN STRAIGHT VIA A	EED STRAIGHT TURN RIGHT AT DRAM TO AMETHYST ROAD PROCEED STRA	FT AT VOORTREKKER STREET TURN LEFT INTO KIRKLAND STREET, TURN LEFT INTO ALLEN ENSBURG DRIVE PROCEED STRAIGHT, VIA MONTE VISTA, TURN LEFT INTO AQUAMARINE DRIVE, JGHT TURN RIGHT AT DRAKENSBURG DRIVE, TURN LEFT INTO VICTORIA ROAD PROCEED ING CENTRE, TURN RIGHT AT ROBOT INTO ALLEN STREET PICK AND DROP TO AND FROM.
12.8	2100F582026010	0057648 - NEWCASTLE TO ERMELO	
	AND TURN LEFT ERMELO WITH F	TO JOIN N11 ROAD TO VOLKRUST E	KER STREET AND TURN LEFT TO34 KIRKLAND STREET AND TURN LEFT TO31 ALLEN STREET NTER TO VOLKRUST WITH LAINGSNEK STREET AREMESFORT ENTER WITH NI1 ROAD TO UBERT STREET AND TURN LEFT TO ENNIS STREET AND TURN RIGHT TO NAUDE STREET TO THE SAME ROUTE.
12.9		057649 - NEWCASTLE TO PIET RETIE	
	AND TURN LEFT AMABOLA ENTE STREET AND TU	<sup>-</sup> VOLKRUST ROAD N11 ROAD TO VOL R WITH R543 TO PIET RETIEF ENTER JRN LEFT WITH MARK STREET ENTER	KER STREET AND TURN LEFT TO R94 KIRKLAND STREET AND TURN LEFT TO 31 ALLEN STREET KRUST WITH LAINGSNEK STREET AND TURN RIGHT TO ROAD R543 TO WAKKERSTROOM TO WITH KRUGER STREET AND TURN WITH WEST END STREET AND TURN LEFT WITH BRAND INTO APPROVED TAXI RANK IN PIET RETIEF AND RETURN USING THE SAME ROUTE.
12.10	FROM NEWCAS LEFT TO VREDE AND RETURN U	AND TURN RIGHT TO R543 TURN LEI SING THE SAME ROUTE.	KER STREET TURN LEFT TO34 KIRKLAND STREET TURN LEFT TO 31 ALLEN STREET AND TURN T WITH KERK STREET AND TURN RIGHT WITH CILLERS STREET TO APPROVED VREDE TAXI RANK
12.11		0057656 - NEWCASTLE TO FRANKFOR	
	AND TURN LEFT NAMAHADI STR	TO ROAD R34 TURN RIGHT TO R103 EET ENTER INTO APPROVED TAXI RA	KKER STREET AND TURN LEFT TO34 KIRKLAND STREET AND TURN LEFT TO 31 ALLEN STREET AND TURN LEFT TO R34 ENTER WITH BACK STREET FRANKFORT WITH RIGHT AND TURN RIGHT NK IN FRANKFORT AND RETURN USING THE SAME ROUTE.
12.12		0057659 - NEWCASTLE TO AMERSFO	
	FROM NEWCAS N11 ROAD TO V RANK AND RET	OLKRUST ENTER VOLKRUST WITH L/	STREET TURN LEFT WITH 34 KIRKLAND STREET AND TURN LEFT TO 31 ALLEN STREET AND JOIN INGSNEK STREET N11 AMERSFOORT ENTER WITH SCHEDING STREET INTO APPROVED TAXI
12.13		0057662 - NEWCASTLE TO NORMANE	
			STREET TURN LEFT WITH SUTHERLAND STREET TURN RIGHT WITH SCOTT STREET TO AND DROP RETURNING USING SAME ROUTE.
12.14	FROM MADADE COLLEGE, MAG KWASBALI TAVI STRAIGHT TO B INGAGANE ROA (MATUKUSA) RO NEWCASTLE IN	ISTRATE OFFICE. OR FROM MADADE ERN (BETWEEN2 AND 3), TURN LEFT P GARAGE, AMAJUBA DISTRICT MUN D INTERSECTION. TURN RIGHT AT TI 3BOT PROCEED STRAIGHT TO RAILW TO ARBOR PARK TOWN HOUSES, PR ER STREET PROCEED ACROSS TER	EWCASTLE URN LEFT INTO BEER WHOLESALE, TURN RIGHT AT ROBOT, AND PROCEED TO AMAJUBA NI LIBRARY, TURN RIGHT TO ROAD INTERSECTION BETWEEN SECTION2 AND 3, TURN LEFT TO METHODIST CHURCH, PROCEED TO SECTION 1 CLINIC, KHUZANI SHOPPING CENTRE, PROCEED IICIPALITY OFFICE, IKHWEZI SECTION/POLICE STATION, TURN RIGHT AT ROBOT, TURN RIGHT TO TE ROBOT CROSSING INGAGANE RIVER TO MATUKUSA NEW TOWNSHIP AT KEYWAY MOTORS AY STATION KARBOCHEM. TURN LEFT ENTER ROAD M1 AND RIGHT INTO ALLEN STREET TO DCEED ON ALLEN STREET ENTER NEWCASTLE. TURN LEFT AT KIRKLAND STREET, TURN RIGHT MINUS STREET ENTER APPROVED NEWCASTLE TAXI RANK. RETURN WITH THE SAME ROUTE TO
12.15	FROM MADADE BHEKUKUPHIW KWASBALI TAVI MUNICIPALITY ENTER RIGHT AT STREET, PROCI ALTERNATE: RI STARTING POIN	A RESTAURANT, LEFT AT EHASHINI S RN, TURN LEFT AT METHODIST CHU DFFICE, INTO IKHWEZI SECTION, TO I 183 FROM UTRECHT, OSIZWENI TO N LLEN STREET AT KEYWAY MOTORS ALLEN STREET TO NEWCASTLE, PR ED ACROSS TERMINUS STREET EN DUTE IT SAME AS ABOVE BUT AT KEYWAY	ATSHENI AMHLOPHE TO ENYOKENI SECTION3, TURN LEFT VODACOM CONTAINERS TO TOP TO ST JOHN CHURCH, TURN RIGHT TOWARDS SHOPRITE CENTRE, RIGHT AT CLINIC NØ, TO RCH, TO CLINIC NOI AT SECTION 1 TO SECTION1, TURN LEFT AT BP GARAGE, TO AMAJUBA IADADENI POLICE STATION, TURN RIGHT AT ROBOT, RIGHT AT INGAGANE INTERSECTION ROBOT EWCASTLE, TURN RIGHT AT KEYWAY MOTORS TO EMABHODI, PROTECTION SERVICE TURN PROCEED STRAIGHT, INTO RAILWAY STATION, KARBOCHEM OFF-RAMP TURN LEFT ENTER M, DCEED ON ALLEN STREET, TURN LEFT AT KIRKLAND STREET, TURN RIGHT AT VOORTREKKER TER APPROVED NEWCASTLE TAXI RANK. RETURN WITH SAME ROUTE TO MADADENI TOWNSHIP
			CASTLE, PROCEED STRAIGHT INTO ARBOR PARK SUBURBS PROCEED ALONG TERMINUS STREET I SAME ROUTE TO MADADENI TOWNSHIP.
12.16	FROM ZENZELE FOR DEAF, TUR POLICE STATIO TOWNSHIP. AT ROBOT, PROCE OFFICE, VIA KH MADADENI POL PROCEED STRA TEXTILE INDUS PROCEED TUR KHUZANI SHOP POLICE STATIO	N LEFT CLINIC NO5, SECTION5, VIA N N, TURN RIGHT TO INGAGANE INTER KEWAY MOTORS (MATUKUSA) ROBO ED. TURN LEFT AT CLINIC3 SECTION UZANI SHOPPING CENTER, LEFT AT I ICE STATION ROBOT, PROCEED STR NGHT, TURN AT KEWAY MOTORS INT TRIES OFFLOAD AND LOAD ALL AROI V LEFT AT CLINIC3 SECTION 3 VIA KW PING CENTER, LEFT AT BP GARAGE N ROBOT, PROCEED TO NEWCASTLE	MADADENI HOSPITÁL, TURN LEFT AT THOKOZA SHOPPING CENTRE, TURN RIGHT AT SCHOOL ITOBEKO L. P. SCHOOL, TURN LEFT OR RIGHT AMAJUBA COLLEGE, VIA MAGISTRATE OFFICE, VIA SECTION, TURN RIGHT AT THE ROBOT CROSSING INGAGANE RIVER, VIA MAGISTRATE OFFICE, VIA TURN RIGHT AT INTERSECTION BETWEENS AND 2 TOWARDS BEER WHOLESALE, TURN LEFT AT 3 VIA KWASIBALI TAVERN, TURN LEFT AT METHODIST, VIA SECTION I, VIA AMAJUBA DISTRICT 30 GARAGE, VIA MAGISTRATE VIA AMAJUBA DISTRICT, VIA IKHWEZI SECTION, TURN RIGHT AT AIGHT TURN RIGHT INTO PAS ROAD TO MATUKUSA NEW SETTLEMENT (PICK AND DROP) 0 ASIPHEPHE ROAD PROCEED STRAIGHT ENTER ALBERT WESSELS DRIVE TO NEWCASTLE IND TEXTILE INDUSTRIES OR RETURN WITH SAME ROUTE TO MADADENI APPROVED TAXI RANK. ASBALI TAVERN, LEFT AT METHODIST, VIA SECTION, VIA AMAJUBA DISTRICT OFFICE, VIA (IA MAGISTRATES OFFICE VIA AMAJUBA DISTRICT VIA IKHWEZI SECTION, RIGHT AT MADADENI OR RETURN WITH SAME ROUTE TO APPROVED CHECKERS TAXI RANK.
12.17	FROM BREWER TURN RIGHT AC STRAIGHT, TUR INTERSECTION AMAJUBA TECH PROCEED STRA RAILWAY STATI HOUSES, PROC	ROSS ROAD MOYOMUHLE TAXI RAN N LEFT ZENZELE SHOPPING CENTEF SHORT HOMES. VIA CRIPPLE CENTR NOLOGY CENTRE, LEFT ENTER ROA NGHT TO INGAGANE RIVER, VIA MATT ON, KARBOCHEM, TURN LEFT ENTEF EED ON ALLEN STREET ENTER NEW	D) TO NEWCASTLE VERN (KWAMSIMANGO), TURN LEFT AT BREWERY, VIA ITHALA INDUSTRIAL SITE AT SECTION, VERN (KWAMSIMANGO), TURN LEFT AT BREWERY, VIA ITHALA INDUSTRIAL SITE AT SECTION, AT SECTIONS, PROCEED BETWEEN SECTIONS AND MADADENI HOSPITAL. TURN RIGHT AT ROAD E VIA EDUCATION (OFFICE INCULI OFFICE) ROAD BETWEEN SECTIONS OPENING VELD, VIA D FROM OLD KZT DEPOT, BEER WHOLESALER, VIA AMAJUBA COLLEGE, VIA MAGISTRATE OFFICE JKUSA NEW TOWNSHIP. AT KEWAY MOTORS (MATUKUSA) ROBOT PROCEED STRAIGHT VIA ROAD N1 AND RETURN RIGHT INTO ALLEN STREET TO NEWCASTLE, VIA ARBOR PARK TOWN CASTLE, TURN LEFT AT KIRKLAND STREET, TURN RIGHT AT VOORTREKKER STREET, PROCEED TAXI RANK. RETURN WITH SAME ROUTE TO MADADENI TOWNSHIP.

K2		transport		0 A 7 E T T E
2		transport Department:		
		Transport		LGKZNG22-2019-AUG
	SISTING SALE	Province of KwaZulu-Natal		REGION: ALL
12.18		0057621 - MADADENI TO MADADENI (SIBI	,	
		TLE TAXI RANK, TURN LEFT INTO TERMI ALLEN STREET.	NUS STREET, TURN RIGHT AT VOORTREKKER	STREET, TURN LEFT AT KIRKLAND STREET, ANI
	ALTERNATIVE.			
	HOSPITAL NEW VILLAGE RETUR INGAGANE ROA PROCEED STRA	CASTLE PRISON TURN RIGHT INTO ALLE RN SAME ROUTE ACROSS N11, LEFT INTO D, TURN LEFT TO KILBARCHEN GOLF CL	N STREET, PROCEED TURN RIGHT INTON 1 LA	ENUE RETURN SAME ROUTE TURN LEFT INTO THELEZI STREET VIA OLD POWERSTATION.
	ALTERNATIVE.			
	STREET, PROCE HOSPITAL STRE TO MADADENI, STRAIGHT ENTE	EED STRAIGHT TURN LEFT AT SUTHERLA EET PROCEED STRAIGHT TURN RIGHT AL OSIZWENI AND UTRECHT, TURN RIGHT K ER VEZIBUHLE SETTLEMENT (KNOWN AS	SS TERMINUS STREET, TURN LEFT AT VOORT IND STREET VIA PICK N PAY SHOPPING CENTI LEN STREET VIA ARBOR PARK SUBURB, TURN ARBOCHEM VIA KARBOCHEM PROCEED STRA EMPONGPONGWENI) RETURN WITH THE SAM ANGEIGCH AND RETURN AND TURN LEFT TO V	ER VIA TECHNIKON SA. TURN LEFT AT N LEFT ENTER N1 TURN RIGHT INTO P483 ROAD NIGHT VIA ROY POINT CEMETERY, PROCEED IE ROUTE TO NEWCASTLE APPROVED TAXI
12.19	FROM MADADE MUNICIPALITY C METHODIST CH AT KWAMABOY, CLINIC, AND PR SHOPPING CEN AMAZULU HIGH TURN RIGHT AT MILE STOP, VIA QHUBIMFUNDO HLANGANANI SI (OSIZWENI) ANI HOMES HOUSIN THE THIRD ROA HOUSE, VIA 5 S	DFFICES, TURN RIGHT AT BP GARAGE PF URCH. SECTIONS 1 PROCEED STRAIGHT A. VIA EHASHINI STOP. VIA ST HOHN CHU OCEED VIA MADADENI LIBRARY, VIA BEE TER, TURN RIGHT AND TURN LEFT VIA M SCHOOL, TURN RIGHT AT FOAD INTERS MADADENI BREWERY VIA MOYOMUHLE BLAAUBOSCH AREA, TURN RIGHT AT EM S. P. SCHOOL AND VIA XOLANI HIGH SCH OPPING CENTRE, PROCEED STRAIGHT, J. S.A.P. S. STATION, TURN LEFT PROCEEI IG, TURN RIGHT AT MATSHEKETSHENI SI D FROM KHUZANI SHOPPING CENTRE, T AR CENTRE AND FIRE STATION OSIZWE	ADADENI HOSPITAL ROAD BETWEEN SECTION ECTION (ROAD BETWEEN SECTION6 AND SEC TAXI RANK, TURN LEFT AT THE ROBOT ENTEF IPANGENI, TURN LEFT ENTER OSIZWENI TOWI 400L. TURN RIGHT AT KWAMASHU STOP. TUR TURN RIGHT AT ROAD INTERSECTION VIA OS 0 STRAIGHT TO TOP TANK, TURN LEFT KWAME ECTION, VIA KWA BOB SHOPPING CENTRE, AN	ICH, VIA KHUZANI SHOPPING CENTRE VIA ERSIDE HOUSES AND SECTIONS TURN RIGHT CENTER VIA CLINIC SECTIONS, TURN LEFT AT ING STATION. PROCEED STRAIGHT, AT ZENZELE V6 AND MADADENI HOSPITAL, TURN LEFT AT TITON7), VIA MADODA SHOPPING ENTERPRISE, R ROAD TO OSIZWENI AND UTRECHT VIA NINE NSHIP (SOUTH), PROCEED STRAIGHT VIA NLEFT AT MPHAZIMA RESTAURANT AND IZWENI BUSINESS ARE, VIA POST OFFICE BHOKO (SAND SUPPLY DEPORT) VIA LONG ID MASKOPHASINI, TURN LEFT AT DEPOT. ON ENTER, TURN RIGHT AT KWA VILAKAZI CORNER PROCEED STRAIGHT VIA KAKALASPAN AREA
12.20	2100F52202BQ0	0057623 - NEWCASTLE TO NEWCASTLE (	IMPONDO/BAHLOKAZI)	
	STREET, VIA PIO PROCEED VIA C CHEMSFORD RO CHEMPSFORD RO SAME ROAD RO	CK N PAY SHOPPING CENTRE, PROCEED XALTEX GARAGE (PETROL), VIA RICHVIEV DAD, VIA FARMERS ASSOCIATION AUCTI ROAD, PROCEED STRAIGHT. AT CHEMPS 21 FROM HAIGH SCHOOL VIA CHEMSFOF	V CIVIC HALL, VIA BABS SCRAP YARD, VIA NCA ON SALE, TURN RIGHT TO ROAD D502 TO EKUS	30UNDARY STREET AT LENOXTON TOWNSHIP, NNDU COMBINED SCHOOL, TURN LEFT AT SENI YOUTH DEVELOPMENT CENTRE, ENTER BAHLOKAZI HIGH SCHOOL. RETURN WITH THE ROUTE FROM GIJIMA SCHOOL <b>R</b> 521, TURN
12.21	2202BR2100F50	0057624 - MADADENI TO NEWCASTLE		
	RIGHT ENGULU LEFT AT LOKOT INTERSECTION, EYETHU MOTOO CENTRE ENTER CRIPPLE CENTF MAGISTRATES MATUKUSA NEV EMABHODINI PF VIA KADBRO VE PROCEED STRA TURN LEFT AT I RANK. RETURN	BENI OR KUSAKUSA ENTER M-SECTION 7 HWAYO BRICK & TILE SUPPLY, TURN RIG ENTER ROAD BETWEEN SECTION 7 (LO. 35 SPARES. PROCEED STRAIGHT ON RO ROAD BETWEEN SECTION 5 MADADENI E, VIA CIRCUIT OFFICE, VIA AMAJUBA T DFFICE, VIA MADADENI POLICE STATION V SETTLEMENT, TURN RIGHT KEYWAY R ROCEED STRAIGHT VIA ENGINE GARAGE HICLE TESTING ENTER HARDWICK STRE NGHT, TURN LEFT KINGS HOTEL ENTER I (IRKLAND STREET, TURN RIGHT AT VOO SAME ROUTE TO P1 SECTION7.	AND SECTION 6, TURN LEFT PROCEED STRAIG AD BETWEEN MADADENI HOSPITAL AND SECT HOSPITAL, PROCEED STRAIGHT TURN RIGHT ECHNOLOGY CENTRE PROCEED STRAIGHT TU PROCEED STRAIGHT ACROSS ROBOT, TURN DBOT ENTER ASIPHEPHE ROAD PROCEED STI PROCEED STRAIGHT ACROSS4 WAY STOP T	D STRAIGHT VIA EKHAMDUZE STORE, TURN SECTION PROCEED, STRAIGHT TURN RIGHT, AT SHT, VIA AMAZULU HIGH SCHOOL, TURN LEFT AT FION6, TURN LEFT AT ZENZELE SHOPPING ENTER ROAD SECTION5 AND OPEN VELD, VIA JRN LEFT, VIA AMAJUBA COLLEGE, VIA RIGHT ON 1983 ROAD, TO NEWCASTLE, VIA RAIGHT ENTER ALBERT WESSELS DRIVE, VIA TURN RIGHT AT ROBOT INTO FARADAY STREET, CRESCENT TURN RIGHT AT HARDWICK STREET LEFT. ALLEN STREET PROCEED STRAIGHT,
12.22	FROM APPROVE KIRKLAND STRE P483 ROAD VIA RIVER PROCEE	EET, TURN RIGHT AT ALLEN STREET PRC OSIZWENI TO UTRECHT, TURN RIGHT AT D STRAIGHT ACROSS R33 ROAD ENTER I	UTRECHT ROAD INTERSECTION ENTER ROAD	TURN LEFT ENTER MI ROAD, TURN RIGHT INTO D 134 ROAD. PROCEED STRAIGHT AT BLOOD RACE SHOPPING CENTRE PROCEED STRAIGHT
12.23	FROM NEWCAS ENTER TO VOLP TO MARGEZON SCHWEPING ST	KRUST WITH LAINGSNEK TO AMEEFOOR ENTER WITH R39 TURN RIGHT TO R17, T	STREET AND TURN LEFT TO <b>R4 KIRKLAND</b> ST I M1 ENTER WITH SCHEPING STREET, TURN L JRN RIGHT TO R39 TO BETHAL TURN LEFT M1 IURN LEFT AND TURN RIGHT TO CLER STREE	EFT TO SYBRANDS VAN NIE KERK STREET R39 7 ERMELO ROAD ENTER TO BETHAL
12.24	FROM NEWCAS			TO31 ALLEN STREET AND TURN LEFT TO ROAD ETURN USING THE SAME ROUTE.
12.25	FROM MADADE PASS MAGISTR STATION KARBO	ATE OFFICE PROCEED TO TURN RIGHT A	E, TURN RIGHT BETWEEN SECTION 5 AND SEC IT INGAGANE RIVER PROCEED TO MATUKUZA D TURN RIGHT INTO ALLEN STREET TO NEWC RANK AND RETURN.	ROBOT PROCEED STRAIGHT TO RAILWAY



	<b>transport</b> Department:         Transport         Province of KwaZulu-Natal		GAZETTE LGKZNG22-2019-AUG REGION: ALL
1)	Application Number: APP0115112	2)	Gazette Number: LGKZNG22-2019-AUG
3)	Applicant: L SINGH ID NO. 6508105108084 Association: CITY TAXI OWNERS ASSOCIATION	4)	Applicant Address: 1 SOHAN CRECENT RAISETHORPE PIETERMARITZBURG 3201
5)	Existing Licence Holder: NOT APPLICABLE ID NO. NOT APPLICABLE	6)	Existing Licence Holder Address: NOT APPLICABLE
7)	Type of application: NEW OPERATING LICENCE	8)	Operating Licence Number: LGKZN0403000381
9)	Vehicle Type: MINIBUS	10)	1 X 15 (SEATED) + 0 (STANDING)
11)	Region: UMGUNGUNDLOVU		
12.1	VIA: RETIEF, PRINCE, GEORGE, GARFIEL, CHURCH, RETIEF, PRI	NCE ALÉRED, ECHO	REET RANK NO.3-CHURCH STREET TO PIETERMARITZ (KPC0038) D, OHRTMANN, N3 TO (DESTINATION): DURBAN OUTBOUND ETIRF STREET RANK NO.3-CHURCH TO PIETERMARITZ (KPX0038)

		transport		GAZETTE
9		Department:		LGKZNG22-2019-AUG
4		Transport <b>Province of KwaZulu-Natal</b>		REGION: ALL
1)	Application Nur	nber: APP0115124	2)	Gazette Number: LGKZNG22-2019-AUG
3)		KOZANI ZAMO SANGWENI	_) 4)	Applicant Address:
	ID NO. 75013054		.,	PO BOX 1136 VRYHEID 3100
5)	Existing Licence ID NO. 50092453	e Holder: MC SANGWENI 379082	6)	Existing Licence Holder Address: P.O. BOX 1136 VRYHEID KWAZULU-NATAL
7)	Type of applicat	tion: DECEASED TRANSFER	8)	3100 Operating Licence Number: LGKZN0803000442
9)	Vehicle Type: M		0) 10)	1 X 15 (SEATED) + 0 (STANDING)
11)	Region: ZULUL/		10,	
12.1	2209R32100M10	0048080 - GLUCKSTADT TO GLUCKSTADT		
	STORE TO JOIN		OBA AND PROCE	NNAMED ROAD, NTABANKULU TO JOIN <b>2</b> 19 PASS GLUCKSTADT ED TO EAST STREET AND TURN RIGHT INTO CHURCH STREET, JCKSTADT.
12.2		0048081 - NHLOPHENI TO VRYHEID		
	TO ENHLOPHEN GLUCKSTADT A	II ROAD, GO STRAIGHT TO JOIN R34 TO TURN LEFT	TAND GO STRAIG D STRAIGHT TO JO	SING EDIPHINI, KWAMLAMBO, ZWELISHA AND WITPOS AND RETURN SHT PASS WHITE MFOLOZI GARAGE, AND PROCEED TO OIN EAST STREET AND CHURCH STREET, TURN RIGHT GØ/4 KM, ENI.
12.3	2209R32207J500	0048082 - SWART MFOLOZI TO VRYHEID		
				STADT TO JOIN R34 AND TURN RIGHT AND PROCEED AT LENJANE AND RETURN WITH THE SAME ROAD TO SWART MFOLOZI.
12.4	2100M12209R30	0048083 - MPEMBENI TO VRYHEID		
	TURN LEFT TO			I STORE, TURN RIGHT INTO P220 ROAD, TO MSAGWENI STORE, HT GO1/4KM, TURN LEFT TO PLAZA TAXI RANK AND RETURN WITH
12.5	2209R32100M10	0048084 - DUVELA TO VRYHEID		
				9 TO GLUCKSTADT AND JOIN R34 AND TURN RIGHT AND PASS TO PLAZA TAXI RANK AND RETURN WITH THE SAME ROAD TO
12.6	2209R32207J500	0048085 - OGEDLENI TO VRYHEID		
	NHLAZATSHE S		UMFOLOZI GARA	ATINI, JOIN 1704 TO P244/1, TURN RIGHT PASS TWASANA HOSPITAL, GE, GLUCKSTADT, LENJANE TO JOIN EAST STREET TURN RIGHT GEDLENI.
12.7	2209R32209R30	0048086 - DLEBE TO VRYHEID		
	NHLAZATSHE S		T PASS WHITE UI	ED TO P244/1, TURN RIGHT TO PASS THWASANA HOSPITAL, MFOLOZI GARAGE, GLUCKSTADT, LENJANE TO JOIN EAST STREET TURN WITH THE SAME ROAD TO DLEBE.
12.8	2209R32100M10	0048087 - GWEBU TO VRYHEID		
				AND PROCEED ALONG D304, D37, D42, P14-4 TO D34-3 TO JOIN ZA TAXI RANK AND RETURN WITH THE SAME ROAD TO GWEBU.
12.9	220B7U220B7V0	0176899 - GLUCKSTADT TO EMONDLO		
		TADT RANK P219 PASS TO JOIN R34 TURN RIGHT AI KSTADT TAXI RANK.	ND TURN LEFT TO	D JOIN P463 MONDLO TAXI RANK THEN RETURN TO THE SAME
12.10	220B7U1205C41	0176901 - GLUCKSTADT TO GERMINSTON		
	FROM GLUCKSTADT TAXI RANK P219 PASS TO JOIN R34 AND TURN RIGHT TO DUNDEE ROAD BYPASS,RTI TURN LEFT INTO R3 TURN RIGHT TO BLOOD RIVER R34 PAS UTRECHT,TURN RIGHT TO M1,PROCEED TO MAJUBA AND PASS ALONG THE SAME NATIONAL ROAD TO CHARLESTOWN VOLKRUST,TURN RIGHT TO R23 TO R23 TO PAREKOP,PASS PLAT RAND TO STANDERTON STOP FOR REFRESHMWNTS STAND R2,GRAYLING STAND TO BALFOUR TO HEIDELBURG,TURN RIHGT TO N3 AND TURN LEFT TO M43 BARRY MARIOUS ROAD VOLSLOORUS TAXI RANK TURN TO N3 AND TURN LEFT JOIN M2 TURN TO REFINERY BOARD TURN LEFT TO JACK STREET,TURN RIGHT TO RAILWAY STREET AND TURN LEFT TO GERMISTON TAXI RANK AND RETURN TO GLUCKSTADT TAXI RANK			

	<b>transport</b> Department:         Transport         Province of KwaZulu-Natal		GAZETTE LGKZNG22-2019-AUG REGION: ALL
1)	Application Number: APP0115130	2)	Gazette Number: LGKZNG22-2019-AUG
3)	Applicant: QR MKHIZE ID NO. 6611025518083 Association: ENGONYAMENI TAXI OWNERS ASSOCIATION	4)	Applicant Address: 665 KINGSWAY ROAD P O AMANZIMTOTI DURBAN KWA-ZULU NATLA 4126
5)	Existing Licence Holder: NOT APPLICABLE ID NO. NOT APPLICABLE	6)	Existing Licence Holder Address: NOT APPLICABLE
7)	Type of application: NEW OPERATING LICENCE	8)	Operating Licence Number: LGKZN1103000154
9)	Vehicle Type: MINIBUS	10)	1 X 15 (SEATED) + 0 (STANDING)
11)	Region: NINGIZMU 1		
12.1	21004R2209WC00049709 - ENGONYAMENI TO ISIPINGO FROM AN APPROVED RANK ON ROAD P725, INTO AND ALONG D1031, L ALONG THE WAY),LEFT INTO P725 INTO MANGOSUTHU HIGHWAY, RIGI ALEXANDER AVENUE, INTO ALEXANDER AVENUE TAXI RANK, ISIPINGO RIGHT INTO CHURCH LANE, LEFT INTO OLD MAIN ROAD AND PROCEEI REVERSE.	HT INTO PRIN O AND RETUF	CE MCAIZENI DRIVE, RIGHT INTO OLD MAIN ROAD, RIGHT INTO IN INTO AND ALONG ALEXANDER AVENUE, INTO THOMAS AVENUE

		<b>transport</b> Department: Transport Province of KwaZulu-Natal		GAZETTE LGKZNG22-2019-AUG REGION: ALL	
1)	Application Nur	nber: APP0115136	2)	Gazette Number: LGKZNG22-2019-AUG	
3)	Applicant: SAM ID NO. 8102075	KHANYEZI	4)	Applicant Address: D720 KWADABEKA CLERNAVILLE 3610	
5)	Existing Licenc ID NO. 4808170	<b>e Holder:</b> ZS MSABALA 540084	6)	Existing Licence Holder Address: LOT 1591 INANDA GLEBE DURBAN KWAZULU-NATAL 4000	
7)	Type of applica	tion: NORMAL TRANSFER	8)	Operating Licence Number: LGKZN1503002056	
9)	Vehicle Type: M	INIBUS	10)	1 X 15 (SEATED) + 0 (STANDING)	
11)	Region: DURBA	N WEST			
12.1	21004R2206RK0	0048118 - CLERMONT TO DURBAN			
	ROAD, TURN RI ALIWAL STREE UNIVERSITY AV ROAD ONTO N3	GHT INTO M13 JOIN N3, WESTERN FREE WAY, TURN R F, TURN LEFT INTO PINE STREET, TURN RIGHT INTO R ENUE TURN RIGHT INTO RANK NO231 WARWICK AVEN OFF RAMP AND USE SAME ROUTE TO CLERMONT TA:	IGHT INTO GR USSELL STRE NUE AND RETU	ROAD, TURN LEFT INTO OTTO VOLEK ROAD JOIN STAPLETON EY STREET, TURN LEFT INTO WEST STREET, TURN LEFT INTO ET, TURN LEFT INTO LEOPOLD STREET, JOIN MARKET STREET, JRN WITH WARWICK AVENUE, TURN LEFT INTO CANNONGATE	
12.2	<ol> <li>21004R2206P90048121 - CONDITIONS GENERAL CONDITIONS APPLICABLE TO ALL ROUTES:</li> <li>1).PASSENGERS MAY BE PICKED UP AND/OR SET DOWN ONLY AT DESIGNATED TAXI RANKS OR TAXI STOPS, WHICH SHALL EXCLUDE BUS STOPS.</li> <li>2) ON THE INBOUND TRIP TO DURBAN, NO PASSENGERS MAY BE PICKED UPEN ROUTE FROM ENTERING THE NS, UNTIL REACHING UNIVERSITY AVENUE TAXI RANK NO231</li> <li>3) ON THE TRIP TO MOLWENI WYEBANK, NO PASSENGERS MAY BE SET DOWN UNTIL REACHING M3.</li> <li>4) ENTRY OR RANKING ON PRIVATE PROPERTY IS NOT PERMITTED WITHOUT THE WRITTEN PERMISSION OF THE LANDLORD, A COPY OF WHICH MUST BE SUPPLIED TO THE BOARD.</li> <li>5) WITHOUT HAVING ENTERED INTO AN AGREEMENT WITH OTHER OPERATORS ON A COMMON ROUTE, AS CONTEMPLATED BY SECTION88(2) OF AC 2000, THE PICKING UP OR SETTING OF PASSENGERS ON SUCH AGREEMENT MUST BE SUPPLIED TO THE BOARD.</li> <li>6) AT RANKS, WHETHER ON-STREET OR OFF-STREET, ONLY THE TAXIS THAT CAN BE ACCOMADATED IN THE DEMARCATED AREA MAY OCCUPY TH RANK. EXCESS VEHICLES MUST HOLD ELSEWHERE.</li> <li>7)RANK PERMITS OR LETTERS OF AUTHORITY MUST BE PRODUCED IN RESPECT OF ALL RANKS IN MUNICIPAL AREAS, IN PARTICULAR MAJOR TOW AND CITIES AND IN PARTICULAR INTER-PROVINCIAL DESTINATIONS.</li> <li>8) THE ALLOCATION OF ANY ROUTE OR PORTION OF ROUTE IS SUBJECT TO THE CONDITION THAT IT HAS BEEN APPROVED AND ALLOCATED IN GOOD FAITH AND THAT SUCH ROUTE WILL BE INVALID SHOULD IT TRANSPIRE THAT THE ROUTE OR PORTION THERE OF WILL, OR HAS CAUSED CONFLICT DUE TO IT HAVING BEEN APPROVED BASED ON INCORRECT OR FALSE INFORMATION SUPPLIED TO THE BOARD OR AS RESULT OF AN ERROR.IN SUCH INSTANCE THE OPERATING LICENCE MUST BE RETURNED TO THE BOARD FOR CORRECTION.</li> <li>9) THE VEHICLE MUST BE COVERED BY MOTOR VEHICLE INSURANCE AS WELL AS PERSONAL LIABILITY INSURANCE.</li> </ol>				
12.3	2206PC2206LS00050241 - KWADABEKA D TO DURBAN FROM KWADABEKA D TAXI RANK, PASSING KWADABEKA CLINIC TURN RIGHT INTO NORTH ROAD, TURN RIGHT INTO&RD AVENUE, JOIN DINKLEMAN ROAD, JOIN OTTO VOLEK ROAD, JOIN STAPLETON ROAD, TURN LEFT TO M3, JOIN N3, WESTERN FREE WAY, TURN RIGHT INTO GREY STREET, TUF LEFT INTO WEST STREET, TURN LEFT INTO ALIWAL STREET, TURN LEFT INTO PINE STREET, TURN RIGHT INTO RUSSEL STREET, TURN LEFT INTO LEOPOLD STREET, TURN RIGHT INTO CITY MARKET, UNIVERSITY AVENUE, TURN RIGHT INTO RANK NO231 WARWICK AVENUE AND RETURN WITH WARWICK AVENUE, TURN LEFT INTO CANNONGATE ROAD ALONG NO OFF RAMP AND USING THE SAME ROUTE IN THE OPPOSITE DIRECTION AND PROCEED TO KWADABEKA D TAXI RANK.				
12.4	FROM KK TAXI I STAPLETON RC STREET, TURN CITY MARKET, I	IAD, TURN RIGHT INTO M13 JOIN N3, TURN RIGHT INTO LEFT INTO AILWAL STREET, TURN LEFT INTO PINE ST	) WESTERN FF REET, TURN R / WARWICK AV	ET JOIN DINKELMAN ROAD JOIN OTTO VOLEK ROAD, JOIN REEWAY, TURN RIGHT INTO GREY STREET, TURN LEFT INTO WEST IGHT INTO RUSSEL STREET, TURN LEFT INTO LEOPOLD STREET, T VENUE AND RETURN WITH WARWICK AVENUE TURNING LEFT INTO DING TO KK HOSTEL TAXI RANK.	
12.5	FROM KK RANK TURN RIGHT IN HILL STREET IN INTO LAUTH ST INTO 1ST AVEN	TO CROMPTON STREET, TURN RIGHT INTO UNION LAN TO HILL STREET TAXI RANK AND RETURN WITH HILL S REET, TURN LEFT INTO CROMPTON STREET, TURN LE UE, TURN LEFT INTO NORTH ROAD, TURN RIGHT INTO	NE, TURN LÉFT STREET, TURN FT INTO SHEF	DIN DINKELMAN ROAD, TURN RIGHT INTO SHEPSTONE ROAD, I INTO GLENUGIE ROAD, JOIN MOODIE STREET, TURN LEFT INTO LEFT INTO MOODIE STREET, JOIN GLENUGIE ROAD, TURN RIGHT 'STONE ROAD, TURN RIGHT INTO DINKELMAN ROAD, TURN RIGHT TAXI RANK.	
12.6	FROM KWADAB JOINING OTTO TURN LEFT INTO INTO LEOPOLD	VOLEK ROAD, JOIN STAPLETON ROAD, JOIN M13, JOIN O WEST STREET, TURN LEFT INTO ALIWAL STREET, TU STREET, TO CITY MARKET, UNIVERSITY AVENUE TUR LEFT INTO CANNONGATE ROAD ALONG NO OFF RAMP	N3 TURN RIGI JRN LEFT INTO N RIGHT INTO	DAD, TURN RIGHT INTO AVENUE JOIN DINKELMAN ROAD, HT INTO WESTERN FREEWAY, TURN RIGHT INTO GREY STREET D PINE STREET, TURN RIGHT INTO RUSSEL STREET, TURN LEFT RANK NO231 WARWICK AVENUE AND RETURN WITH WARWICK HE SAME ROUTE IN THE OPPOSITE DIRECTION AND PROCEED TO	
12.7	21004R2206RK0	0048119 - CLERMONT TO PINETOWN			
	STREET, TURN TAXI RANK.			ROAD JOIN SHEPSTONE ROAD, TURN RIGHT INTO CROMPTON OODIE STREET, TURN RIGHT INTO HILL STREET INTO HILL STREET	
	RETURN				
				N RIGHT INTO LAUTH STREET, TURN LEFT INTO CROMPTON T ROAD TURN RIGHT INTO NORTH ROAD TO CLERMONT TAXI	

		<b>transport</b> Department: Transport Province of KwaZulu-Natal	GAZETTE LGKZNG22-2019-AUG REGION: ALL
12.8	21004R2206P900	048120 - CLERMONT TO WESTMEAD	
	TURN RIGHT INT TRAFFORD ROA	NT TAXI RANK TURN INTO CLERMONT ROAD JOIN POSSELT ROAD JOIN SHEPSTONE F O LAUGHT STREET, TURN LEFT INTO GLENUGIE ROAD, TURN LEFT INTO OLD MAIN R D JOIN GOODWOOD ROAD, TURN LEFT INTO MAHOGANY ROAD A TO A DESIGNATED IMONT TAXI RANK.	OAD, JOIN RICHMOND ROAD, TURN RIGHT INTO
	STREET, TURN F	IT TAXI RANK TURN RIGHT INTO CLERMONT ROAD JOIN POSSELT ROAD JOIN SHEPS RIGHT INTO LAUTH STREET, TURN LEFT INTO GLENUGIE ROAD, TURN RIGHT INTO OL FFORD ROAD JOIN HILLCLIMB ROAD TO MONZA TO A DESIGNATED TAXI STOP AND R	D MAIN ROAD JOIN RICHMOND ROAD, TURN
	TURN RIGHT INT ALEXANDER RO	IT TAXI RANK TURN RIGHT INTO CLERMONT ROAD JOIN POSSELT ROAD SHEPSTONE O LAUTH STREET, TURN LEFT INTO GLENUGIE ROAD TURN RIGHT INTO OLD MAIN RO AD, TURN LEFT TO MALCOLM ROAD, TURN RIGHT INTO CIRCUIT ROAD, TURN RIGHT I IGNATED TAXI STOP AND RETURN ALONG THE SAME ROUTE TO CLERMONT TAXI RAI	DAD JOIN RICHMOND ROAD, TURN RIGHT INTO NTO CLARK ROAD, TURN LEFT INTO ALEXANDER
12.9	2206PC2206RK0	0050236 - KWADABEKA A TO PINETOWN	
	TURN RIGHT INT JOINING MOODIE STREET JOIN GL	EKA A TAXI RANK, PASSING KK HOSTEL TURN LEFT INTO NORTH ROAD, TURN LEFT IN O SHEPSTONE ROAD, TURN RIGHT INTO CROMPTON STREET, TURN RIGHT INTO UNI E STREET, TURN LEFT INTO HILL STREET, INTO HILL STREET TAXI RANK AND RETURN ENUGIE ROAD TURN RIGHT INTO LAUTH STREET, TURN LEFT INTO CROMPTON STRE KELMAN ROAD TURN LEFT INTO NORTH ROAD, AND PROCEED TO KWA-DABEKA A TA	ON LANE, TURN LEFT INTO GLENUGIE ROAD N WITH HILL STREET, TURN LEFT INTO MOODIE EET, TURN LEFT INTO SHEPSTONE ROAD TURN
12.10	2206PC2206RK0	0050238 - KWADABEKA D TO PINETOWN	
	ROAD, TURN RIC ROAD JOIN MOC STREET JOIN GL	EKA, D TAXI RANK, PASSING KWA- DABEKA CLINIC TURN RIGHT INTO NORTH ROAD, T GHT INTO SHEPSTONE ROAD, TURN RIGHT INTO CROMPTON STREET, TURN RIGHT IN IDIE STREET, TURN RIGHT INTO HILL STREET, INTO HILL TAXI RANK AND RETURN WI IENUGIE ROAD, TURN RIGHT INTO LAUTH STREET, TURN LEFT INTO CROMPTON STR KELMAN ROAD, TURN LEFT INTO 1ST AVENUE, LEFT INTO NORTH ROAD AND PROCEE	ITO UNION LANE, TURN LEFT INTO GLENUGIE ITH HILL STREET, TURN LEFT INTO MOODIE EET, TURN LEFT INTO SHEPSTONE ROAD, TURN
12.11	2206PC2206RK0	0050247 - KK HOSTEL TO WESTMEAD	
	TURN LEFT INTO RICHMOND ROA	XANK TURN LEFT INTO NORTH ROAD, TURN RIGHT INTO 12TH STREET, JOIN DINKELM/ O CROMPTON STREET, TURN RIGHT INTO LAUTH STREET, TURN LEFT INTO GLENUGIE D, TURN RIGHT INTO TRAFFORD STREET, JOIN GOODWOOD ROAD, TURN LEFT INTO ONG THE SAME ROUTE TO KK TAXI RANK.	E ROAD, TURN RIGHT INTO OLD MAIN ROAD,
	ROAD, TURN RIG ROAD, TURN RIG	XANK TURN LEFT INTO NORTH ROAD, TURN RIGHT INTO 12TH STREET JOIN DINKELMA GHT INTO SHEPSTONE ROAD, TURN RIGHT INTO CROMPTON STREET, TURN RIGHT IN GHT INTO OLD MAIN ROAD, RICHMOND ROAD, TURN RIGHT INTO TRAFFORD STREET XI STOP, AND RETURN ALONG THE SAME ROUTE TO KK TAXI RANK.	TO LAUGHT STREET, TURN LEFT INTO GLENUGIE
	ROAD, TURN RIG ROAD, TURN RIG	XANK TURN LEFT INTO NORTH ROAD, TURN RIGHT INTO3RD AVENUE JOIN DINKELMAI SHT INTO SHEPSTONE ROAD, TURN RIGHT INTO CROMPTON STREET, TURN RIGHT IN GHT INTO OLD MAIN ROAD, RICHMOND ROAD, TURN RIGHT INTO ALEXANDER ROAD, T OAD, TURN RIGHT INTO CLARK ROAD, TURN LEFT UNTO ALEXANDER ROAD TO A DES D KK TAXI RANK.	ITO LAUGHT ROAD, TURN LEFT INTO GLENUGIE FURN LEFT INTO MALCOM ROAD, TURN RIGHT

		<b>transport</b> Department: Transport Province of KwaZulu-Natal		GAZETTE LGKZNG22-2019-AUG REGION: ALL
1)	Application Nu	nber: APP0115144	2)	Gazette Number: LGKZNG22-2019-AUG
3)	Applicant: SJ S ID NO. 8008155	HELEMBE	4)	Applicant Address: PO BOX1461 NEWCASTLE KWAZULU-NATAL 2940
5)	Existing Licence ID NO. NOT API	e Holder: NOT APPLICABLE PLICABLE	6)	Existing Licence Holder Address: NOT APPLICABLE
7)	Type of applica	tion: NEW OPERATING LICENCE	8)	Operating Licence Number: LGKZN0103000531
9)	Vehicle Type: N	IINIBUS	10)	1 X 15 (SEATED) + 0 (STANDING)
11)	Region: AMAJU	BA		
12.1	FROM MDAKAN NTENDEKA, HA KIRKLAND STRI	EET, TURN RIGHT VOORTREKKER ST, TURN LEFT TERMI	M, KWAMATH	IUKUZA JOIN NI 1 VIA EMMASOTSHENI ENTER ALLEN ST, TURN LEFT
12.2	FROM NEWCAS AT ALLEN STRE BLAAUBOSCH ( BLOODRIVER E BEFORE ENTER	ET PROCEED STRAIGHT VIA ARBOR PARK SURBURB, TU DSIZWENI TO UTRECHT, TURN RIGHT AT UTRECHT ROAD NTER R33 ROAD AND CROSS ROADS STRAIGHT VIA STII	URN LEFT N D INTERSEC LWATER BP ROCEED STR	TREKKER STREET, TURN LEFT AT KIRKLAND STREET, TURN RIGHT I ROAD PROCEED STRAIGHT TURN RIGHT TO P483 ROAD, VIA TION ENTER B4 ROAD PROCEED STRAIGHT, TURN LEFT AT GARAGE ON ROAD TO VRYHEID, TURN RIGHT ACROSS ROADS AIGHT VIA ULUNDI, VIA MELMOTH, TURN LEFT AT ENKWALINI TURN SAME ROUTE TO NEWCASTLE.
12.3	FROM NEWCAS TURN RIGHT EN TURN RIGHT TO		HELPMEKKA TURN RIGH	
12.4	FROM NEWCST	ITER ALLEN STREET PROCEED STRAIGHT, TURN RIGHT	TO NI1 PASS	NTO VOORTREKKER STREET, TURN LEFT TO KIRKLAND STREET, 5 LADYSMITH INTO N3 DROP OFF HARRISMITH AND STRAIGHT, 3 ED TO QWAQWA TAXI RANK AND RETURN WITH PASSENGERS VIA
12.5	FROM NEWCAS	0055712 - NEWCASTLE TO VREENIGING. TLE TAXI RANK IN TERMINUS STREET LEFT VOORTREKI D R103 LEFT INTO N3 LEFT INTO R54 LEFT INTO GENERA	KER STREET L HERTZORO	TURN LEFT KIRKLAND STREET INTO ALLEN STREET LEFT INTO 3 ROAD LEFT INTO UNION LEFT TO VEREENING TAXI RANK AN
12.6	FROM NEWCAS			EFT KIRKLAND STRET INTO ALLEN STREET LEFT INTO <b>R</b> 4 TURN & GOLD STREET TO BETHLEHEM PROCEED TO WELKOM AND
12.7	2202BQ2202BQ	00055682 - MDAKANE TO NEWCASTLE.		
	FARM, KWARAM JOIN P483, CAV ALBERT STREE	ILAN, MAFAHLAWANE, UBUHLEBOMZINYATHI, TOP RAN AN FARM PICK AND DROP PROCEED TO KWAMATHUKUZ T, TURN LEFT KIRKLAND STREET, TURN RIGHT VOORTR	K 1296, 42 CO ZA TURN RIG REKKER ST, 1	IFUNDWENI, FAIBREEZE JOIN P296 JOKIS, SPRINGBOK, NAAS IMPLEX OFFLOADING AND LOADING AT ALL POINTS, NINE MILES IHT ASIPHEPHE DRIVE. ENTER INDUSTRIAL AREA PASS MI JOIN TURN LEFT TERMINUS ST ENTER TAXI RANK AND RETURN TO ITREET. RESCTRICTIONS ? NO RESTRICTION TO AND FROM.
12.8	FROM NEWCAS STREET, TURN TURN RIGHT CO	RIGHT ENTER ALLEN STREET PROCEED STRAIGHT, TUF DLENSO ROAD, TURN LEFT TO R103, TURN LEFT TO N3, F	RN RIGHT TO PROCEED TO	N RIGHT AT VOORTREKKER STREET, TURN LEFT TO KIRKLAND N1, TURN LEFT TO HELPMEKKAR, TURN RIGHT TO PETERS ROAD, MOOIRIVER TOLLGATE, MARIANHILL TOLLGATE, VIA PINETOWN. DSBORN ROAD. RETURN WITH THE SAME ROUTE TO NEWCASTLE.
12.9	2202BQ2207WL	10055701 - NEWCSATLE TO PONGOLA.		
	TURN RIGHT AT TURN RIGHT IN AT BLOODRIVE REACHING VRY	ALLEN STREET (MAIN STREET) PROCEED STRAIGHT VI TO R483 VIA OSIZWENI TO UTRECH, TURN RIGHT UTREC R ROAD INTERSECTION ENTER R33 AND R34 PROCEED 3 HEID PROCEED ON R34 VIA BHEKUZULU TOWNSHIP EN	A ARBOR PA CHT ROAD IN STRAIGHT V TER R69 ROA	NTO VOORTREKKER STREET, TURN LEFT AT KIRKLAND STREET RK SURBURB, TURN LEFT ENTER N1 ROAD, PROCEED STRAIGHT ITERSECTION ENTER R34 ROAD PROCEED STRAIGHT, TURN LEFT IA STILWATER BP GARAGE, TURN RIGHT AT CROSS-ROAD BEFORE AD, LOUWSBURG, TURN LEFT AT ROAD INTERSECTION ENTER R66 GOLA TAXI RANK, RETURN SAME ROUTE TO NEWCASTLE.
12.10	2202BQ2202DH	10055702 - NEWCASTLE TO LADYSMITH.		
	TURN RIGHT EN WITH THE SAMI	ITER ALLEN STREET TURN RIGHT TO N11 JOIN CRAWCH E ROUTE TO NEWCASTLE.		ENTER VOORTREKKER STREET, TURN LEFT AT KIRKLAND STREET, , TURN LEFT ENTERLADYSMITH APPROVED TAXI RANK RETURN
12.11	2202BQ1205GJ1	0055707 - NEWCASTLE TO JOHANNESBURG		
	NEWCASTLE T	O JOHANNESBURG / BARAGWANATH.		
	TURN LEFT TO JOHANNESBUR STREET, TURN STREET TURN I	ALLEN STREET, TURN LEFT TO MEMEL ROAD FROM MEI G. PROCEED WITH N3 LEFT INTO M2 WEST AND THEN O RIGHT INTO END STREET INTO JEPPE STREET RIGHT IN	MEL ROAD JO FF-RAMP LE ITO VONVEIL STREET LEF	INTO VOORTREKKER STREET, TURN LEFT TO KIRKLAND STREET, OIN F84 AND THEN PROCEED UP TO N3 AND THEN RIGHT TO FT INTO HARROW ROAD AND THEN LEFT INTO MOSELEY ROAD, LEGH THEN LEFT INTO PLEIN STREET AND THEN TURN RISSIK T INTO PARK CITY TAXI RANK. FROM N3 TURN LEFT INTO N12 TURN



transport Department:

Transport Province of KwaZulu-Natal

## GAZETTE

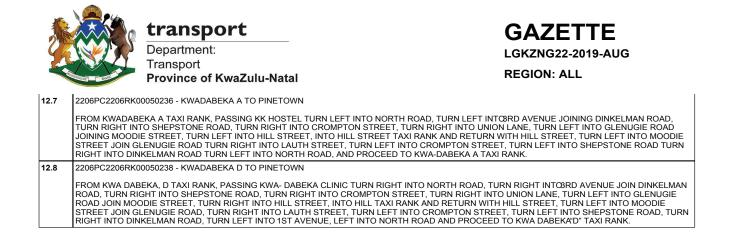
LGKZNG22-2019-AUG

**REGION: ALL** 

12.12 2202BQ2207WL10055708 - NEWCASTLE TAXI RANK TO PIET RETIEF.

	FROM NEWCASTLE TAXI RANK ENTER TERMINUS STREET, TURN RIGHT AT VOORTREKKER STREET, PROCEED STRAIGHT TURN LEFT AT KIRKLAND STREET, TURN LEFT INTO ALLEN STREET PROCEED STRAIGHT, TURN LEFT NEAR R T L OFFICE INTO N1 ROAD PROCEED STRAIGHT, TURN RIGHT AT DE KOCK STREET INTO R543, PROCEED STRAIGHT VIA VUKUZAKHE TOWNSHIP PROCEED ALONG R543 ENTER VAN REBEEK STREET AT WAKKERSTROOM ENTER R543 PROCEED STRAIGHT VIA ZUIDEND STREET PROCEED STRAIGHT TURN LEFT INTO WESTEND STREET ENTER
	APPROVED PIET RETIEF TAXI RANK. RETURN WITH SAME ROUTE TO NEWCASTLE.
12.13	2202BQ81005G10055709 - NEWCASTLE TO ERMELO.
	FROM NEWCASTLE TAXI RANK LEFT KIRKLAND LEFT ALLEN INTO N1 ERMELO TAXI RANK AND RETURN. NO LOADING AND OFFLOADING ALONG N1 UNTIL ERMELO TAXI TANK AND RETURN.
12.14	2202BQ8203DN10055710 - NEWCASTLE TO STANDERTON.
	FROM NEWCASTLE TAXI RANK LEFT VOORTREKKER STREET TURN LEFT KIRKLAND STREET INTO ALLEN STREET LEFT NI1 INTO R23 LEFT TO STANDERTON TAXI RANK AND RETURN.
12.15	2202BQ1203D510055711 - NEWCASTLE TO SPRINGS.
	FROM NEWCASTLE TAXI RANK LEFT VOORTREKKER STREET TURN LEFT KIRKLAND STREET INTO ALLEN STREET LEFT N1 INTO R23 LEFT TO STANDERTON, PROCEED TO BULFOUR TURN LEFT NIGEL TO SPRINGS TAXI RANK AND RETURN.
12.16	2202BS2202BQ00055826 - OSIZWENI TO KWA-MDAKANE.
	FROM OSIZWENI (TOP - RANK) P296 ROAD PASS UBUHLEBOMZINYATHI,MAFAHLAWANE,KWARMLAN,NAAS FARM,SPRINGBOK,JKIS JOIN 128 ROAD FAIRBREEZE,MFUNDWENI,KILKEEL TO APPROVED MDAKANE TAXI RANK.DIRECT AND RETURN.

		<b>transport</b> Department: Transport Province of KwaZulu-Natal		GAZETTE LGKZNG22-2019-AUG REGION: ALL
1)	Application Nur	nber: APP0115145	2)	Gazette Number: LGKZNG22-2019-AUG
<b>1</b>	Applicant: NC N ID NO. 5503250 Association: CL		4)	Applicant Address: 519 NINTH AVENUE CLERNAVILLE 3602
5)	Existing Licenc ID NO. 48081709	e Holder: ZS MSABALA 540084	6)	Existing Licence Holder Address: LOT 1591 INANDA GLEBE DURBAN KWAZULU-NATAL 4000
7)	Type of application	tion: NORMAL TRANSFER	8)	Operating Licence Number: LGKZN1503002057
9)	Vehicle Type: M	INIBUS	10)	1 X 13 (SEATED) + 0 (STANDING)
11)	Region: DURBA	N WEST		
12.1	21004R2206RK0	0048118 - CLERMONT TO DURBAN		
	ROAD, TURN RI ALIWAL STREET UNIVERSITY AV	GHT INTO M13 JOIN N3, WESTERN FREE WAY, TURN RIG F, TURN LEFT INTO PINE STREET, TURN RIGHT INTO RU	GHT INTO GR SSELL STRE JE AND RETU	ROAD, TURN LEFT INTO OTTO VOLEK ROAD JOIN STAPLETON EY STREET, TURN LEFT INTO WEST STREET, TURN LEFT INTO ET, TURN LEFT INTO LEOPOLD STREET, JOIN MARKET STREET, JRN WITH WARWICK AVENUE, TURN LEFT INTO CANNONGATE
12.2	GENERAL CONI 1).PASSENGER: 2) ON THE INBO AVENUE TAXI R 3) ON THE TRIP 4) ENTRY OR R/ MUST BE SUPPI 5) WITHOUT HA' 2000, THE PICKI 6) AT RANKS, W RANK. EXCESS 7)RANK PERMIT AND CITIES ANI 8) THE ALLOCA' GOOD FAITH AN CONFLICT DUE ERROR.IN SUCI	UND TRIP TO DURBAN, NO PASSENGERS MAY BE PICKE ANK NO231 TO MOLWENI WYEBANK, NO PASSENGERS MAY BE SET ANKING ON PRIVATE PROPERTY IS NOT PERMITTED WIT LIED TO THE BOARD. VING ENTERED INTO AN AGREEMENT WITH OTHER OPE NG UP OR SETTING OF PASSENGERS ON SUCH AGREE HETHER ON-STREET OR OFF-STREET, ONLY THE TAXIS VEHICLES MUST HOLD ELSEWHERE. S OR LETTERS OF AUTHORITY MUST BE PRODUCED IN D IN PARTICULAR INTER-PROVINCIAL DESTINATIONS. TION OF ANY ROUTE OR PORTION OF ROUTE IS SUBJEC ID THAT SUCH ROUTE WILL BE INVALID SHOULD IT TRA	ED UPEN RO T DOWN UNT THOUT THE \ ERATORS ON MENT MUST S THAT CAN F RESPECT O CT TO THE C NSPIRE THA OR FALSE II NED TO THE	WRITTEN PERMISSION OF THE LANDLORD, A COPY OF WHICH I A COMMON ROUTE, AS CONTEMPLATED BY SECTION88(2) OF ACT BE SUPPLIED TO THE BOARD. BE ACCOMADATED IN THE DEMARCATED AREA MAY OCCUPY THE F ALL RANKS IN MUNICIPAL AREAS, IN PARTICULAR MAJOR TOWNS ONDITION THAT IT HAS BEEN APPROVED AND ALLOCATED IN T THE ROUTE OR PORTION THERE OF WILL, OR HAS CAUSED NFORMATION SUPPLIED TO THE BOARD OR AS RESULT OF AN BOARD FOR CORRECTION.
12.3	2206PC2206LS0	0050241 - KWADABEKA D TO DURBAN		
	FROM KWADABEKA D TAXI RANK, PASSING KWADABEKA CLINIC TURN RIGHT INTO NORTH ROAD, TURN RIGHT INTO&RD AVENUE, JOIN DINKLEMAN ROAD, JOIN OTTO VOLEK ROAD, JOIN STAPLETON ROAD, TURN LEFT TO M13, JOIN N3, WESTERN FREE WAY, TURN RIGHT INTO GREY STREET, TURI LEFT INTO WEST STREET, TURN LEFT INTO ALIWAL STREET, TURN LEFT INTO PINE STREET, TURN RIGHT INTO RUSSEL STREET, TURN LEFT INTO LEOPOLD STREET, TURN RIGHT INTO CITY MARKET, UNIVERSITY AVENUE, TURN RIGHT INTO RANK NO231 WARWICK AVENUE AND RETURN WITH WARWICK AVENUE, TURN LEFT INTO CANNONGATE ROAD ALONG NO OFF RAMP AND USING THE SAME ROUTE IN THE OPPOSITE DIRECTION AND PROCEED TO KWADABEKA D TAXI RANK.			
12.4	2206PC21004R0	0048109 - KWADABEKA A TO DURBAN		
	JOINING OTTO TURN LEFT INTO INTO LEOPOLD	VOLEK ROAD, JOIN STAPLETON ROAD, JOIN M13, JOIN N O WEST STREET, TURN LEFT INTO ALIWAL STREET, TUF STREET, TO CITY MARKET, UNIVERSITY AVENUE TURN LEFT INTO CANNONGATE ROAD ALONG Nº OFF RAMP AI	13 TURN RIGI RN LEFT INTO RIGHT INTO	DAD, TURN RIGHT INTORD AVENUE JOIN DINKELMAN ROAD, HT INTO WESTERN FREEWAY, TURN RIGHT INTO GREY STREET D PINE STREET, TURN RIGHT INTO RUSSEL STREET, TURN LEFT RANK NO231 WARWICK AVENUE AND RETURN WITH WARWICK HE SAME ROUTE IN THE OPPOSITE DIRECTION AND PROCEED TO
12.5	21004R2206RK0	0048119 - CLERMONT TO PINETOWN		
				ROAD JOIN SHEPSTONE ROAD, TURN RIGHT INTO CROMPTON OODIE STREET, TURN RIGHT INTO HILL STREET INTO HILL STREET
	RETURN			
	STREET, TURN RANK.	LEFT INTO SHEPSTONE ROAD JOIN POSSELT ROAD JOI		N RIGHT INTO LAUTH STREET, TURN LEFT INTO CROMPTON T ROAD TURN RIGHT INTO NORTH ROAD TO CLERMONT TAXI
12.6	21004R2206P90	0048120 - CLERMONT TO WESTMEAD		
	TURN RIGHT IN TRAFFORD ROA	TO LAUGHT STREET, TURN LEFT INTO GLENUGIE ROAD	, TURN LEFT	OIN SHEPSTONE ROAD, TURN RIGHT INTO CROMPTON STREET, INTO OLD MAIN ROAD, JOIN RICHMOND ROAD, TURN RIGHT INTO O A DESIGNATED TAXI STOP AND RETURN ALONG THE SAME
	STREET, TURN	RIGHT INTO LAUTH STREET, TURN LEFT INTO GLENUGI	E ROAD, TUF	ROAD JOIN SHEPSTONE ROAD, TURN RIGHT INTO CROMPTON RN RIGHT INTO OLD MAIN ROAD JOIN RICHMOND ROAD, TURN TAXI STOP AND RETURN TO CLERMONT TAXI RANK ALONG THE
	TURN RIGHT IN ALEXANDER RC	TO LAUTH STREET, TURN LEFT INTO GLENUGIE ROAD T	URN RIGHT	ROAD SHEPSTONE ROAD, TURN RIGHT INTO CROMPTON STREET, INTO OLD MAIN ROAD JOIN RICHMOND ROAD, TURN RIGHT INTO IAD, TURN RIGHT INTO CLARK ROAD, TURN LEFT INTO ALEXANDER ERMONT TAXI RANK.



		<b>transport</b> Department: Transport <b>Province of KwaZulu-Natal</b>		GAZETTE LGKZNG22-2019-AUG REGION: ALL			
1)		nber: APP0115173	2)	Gazette Number: LGKZNG22-2019-AUG			
3)	Applicant: C CE ID NO. 5707245 Association: BE		4)	Applicant Address: PO BOX 289 PORT SHEPSTONE KWAZULU-NATAL 4240			
5)	Existing Licenc ID NO. NOT APF	e Holder: NOT APPLICABLE PLICABLE	6)	Existing Licence Holder Address: NOT APPLICABLE			
7)	Type of applica	tion: NEW OPERATING LICENCE	8)	Operating Licence Number: LGKZN1003000109	Э		
9)	Vehicle Type: M	IINIBUS	10)	1 X 15 (SEATED) + 0 (STANDING)			
11)	Region: UGU-O	GWINI					
12.1	22067A22067A0	0052420 - MAHLOMENYAMA TO PORT SHEPSTO	NE				
		ED TAXI RANK IN MAHLOMENYAMA INTO Æ384 II URN ALONG THE FORWARD ROUTE IN REVERSE		1, INTO APPROVED TAXI RANK IN PORT SHEPSTONE.	OFFLOAD,		
12.2	22067A22067A0	0052421 - NQCAZOLO TO PORT SHEPSTONE					
		ITO P68/2, INTO P3-1, INTO APPROVED TAXI RAN		ITO D923 AT THE T-JUNCTION TURN LEFT INTO 168/1, F RT SHEPSTONE. OFFLOAD, LOAD AND RETURN ALONG			
12.3	22067A22067A0	0052422 - EMABHELENI TO PORT SHEPSTONE					
				NTO A2340 AND AT THE T-JUNCTION, TURN LEFT INTO AD AND RETURN ALONG FORWARD ROUTE IN REVER:			
12.4		0052412 - ST WILLIAMS TO PORT SHEPSTONE	UNE. UTTECAD, EO		<u> </u>		
	FROM APPROVED TAXI RANK IN ST WILLIAM TURN INTO D924, AND PROCEED INTO D923. PROCEED ALONG D923 INTO P68/1. PROCEED ALONG P68/1 INTO P68/2, INTO P3-1, INTO APPROVED TAXI RANK IN PORT SHEPSTONE. OFFLOAD, LOAD AND RETURN ALONG THE FORWARD ROUTE IN REVERSE						
12.5	22067A22067A0	0052413 - ST FAITHS TO PORT SHEPSTONE					
		ED TAXI RANK IN ST FAITHS TURN INTO F68/1 AN OFFLOAD, LOAD AND RETURN ALONG THE FORV		CEED ALONG P68/2, INTO P3-1, INTO APPROVED TAXI F 'ERSE.	RANK IN PORT		
12.6	22067A22067A0	22067A22067A00052414 - ENQANQALA TO PORT SHEPSTONE					
	ALONG P68/1, IN	ED TAXI RANK IN ENQANQALA TURN INTO D921, NTO P68/2. PROCEED ALONG P68/2, INTO P3-1 IN RWARD ROUTE IN REVERSE.	PROCEED ALONG DE ITO APPROVED TAXI	921 AND AT THE T-JUNCTION, TURN RIGHT INTO 168/1. RANK IN PORT SHEPSTONE. OFFLOAD, LOAD AND RI	PROCEED ETURN		
12.7	22067A22067A00052415 - EMVUZANA TO PORT SHEPSTONE						
	INTO P68/2. PR	FROM APPROVED TAXI RANK IN EMVUZANA INTO #2366 AT THE T-JUNCTION TURN RIGHT INTO D115 OR INTO D945 AND / OR PROCEED WITH D1115, INTO P68/2. PROCEED ALONG INTO P68/2, INTO P3-1, INTO AN APPROVED TAXI RANK IN PORT SHEPSTONE. OFFLOAD, LOAD AND RETURN ALONG THE FORWARD ROUTE IN REVERSE.					
12.8	22067A22067A0	0052417 - EMVUZANA TO PORT SHEPSTONE					
	INTO P68/2, PR0	ED TAXI RANK IN EMVUZANA INTO Æ366 AT THE DCEED ALONG INTO P68/2, INTO P3-1, INTO AN A ITE IN REVERSE.	T-JUNCTION TURN I	RIGHT INTODI115 OR INTO D945 AND / OR PROCEED W K IN PORT SHEPSTONE. OFFLOAD, LOAD AND RETUR	/ITH D1115, RN ALONG THE		
12.9	22067A22067A0	0052418 - NYAMANDE TO PORT SHEPSTONE					
	JUNCTION TURI			NTO & 899. PROCEED ALONG A2899 INTO A2900 AND A IVED TAX RANK IN PORT SHEPSTONE. OFFLOAD, LOA			
12.10	22067A22067A0	0052419 - ST. FAITHS MISSION TO PORT SHEPS	TONE				
		ED TAXI RANK IN ST. FAITHS MISSION TURN RIG D TAXI RANK IN PORT SHEPSTONE, OFFLOAD, I		42337, INTO A2337, INTO D1054, INTO A2331, INTO P68/: ALONG THE FORWARD ROUTE IN REVERSE.	2 INTO P3-1		
12.11	22067A22067A0	0052423 - MAWULENI TO PORT SHEPSTONE					
	THE T-JUNCTIO		ED ALONG P68/2 INT	NI, INTO D859. PROCEED ALONG D859 AND PASS DWE O P3-1, INTO APPROVED TAXI RANK IN PORT SHEPSTO			
12.12	2206F12206LS10	0119263 - GUBHUZA TO DURBAN.					
	WITH N2 (TOLL		LUTHULI FREEWAY)	ITS JUNCTION WITH P68/1 BECOMING P68/2 TO ITS JU LEFT TO MOORE ROAD OFF RAMP, ALONG MOORE RO INA LANE AND RETURN.			
		ESTRICTEDE FROM SETTING DOWN ON THE OL		RECEIVING THE UMTENTWENI INTERSECTION UNTIL FTER LEAVING DURBAN UNTIL PASSING UMTETWENI			

	A.	trancoart		0 A 7FTTF	
2		transport Department:		GAZETTE	
		Transport		LGKZNG22-2019-AUG	
	AND GUILAURE SALLE	Province of KwaZulu-Natal		REGION: ALL	
1)		nber: APP0115174	2)	Gazette Number: LGKZNG22-2019-AUG	
3)	Applicant: MA S ID NO. 66102457 Association: CH		4)	Applicant Address: 174 ROAD 701 MONTFORD DURBAN KWA-ZULU NATAL 4092	
5)	Existing Licence ID NO. NOT APP	e Holder: NOT APPLICABLE PLICABLE	6)	Existing Licence Holder Address: NOT APPLICABLE	
7)	Type of applicat	ion: NEW OPERATING LICENCE	8)	Operating Licence Number: LGKZN1203001199	
9)	Vehicle Type: M		10)	1 X 9-16 (SEATED) + 0 (STANDING)	
11)	Region: NINGIZ				
12.1	FROM PRIVATE JOYHURST STR LEFT INTO ROAD INTO CROSSMO CENTRE AND RI	EET, TURN RIGHT INTO CHATSWORTH CIRCLE, LEFT INTO D 701, RIGHT INTO ROAD 751, RIGHT INTO MOORTON DRIV OR DRIVE, LEFT INTO MOORCROSS DRIVE, RIGHT INTO KI ETURN ALONG THE SAME ROUTE TO CHECKERS CENTRE	CROFTD E, LEFT IN LAARWAT IN JOYHU		
12.2	22064X21004R00	0050287 - CHECKERS CENTRE IN JOYHURST STREET IN CH	HATSWOR	TH, TO DURBAN:	
	FROM CHECKERS CENTRE IN JOYHURST STREET, CHATSWORTH, RIGHT INTO MAIN STREET, LEFT INTO CHATSDENE STREET, RIGHT INTO FLORENC NIGHTINGALE DRIVE, LEFT INTO HIGGINSON HIGHWAY, RIGHT INTO CROSSMOOR DRIVE, LEFT INTO MOORCROSS DRIVE, LEFT INTO ROAD1124 UP UNTIL THE CORNER WITH KLAARWATER DRIVE, AND RETURN ALONG ROAD1124, LEFT INTO MOORCROSS DRIVE, INTO ARENA PARK DRIVE, RIGHT INTO MOORTON DRIVE, LEFT INTO ROAD 751, LEFT INTO ROAD 701, RIGHT INTO 702, RIGHT INTO ROAD 502, LEFT INTO ROAD 501, RIGHT INTO ARENA PARK DRIVE, LEFT INTO CHATSWORTH CIRCLE, RIGHT INTO MAIN STREET, INTO ROAD301, RIGHT INTO ROAD 502, LEFT INTO ROAD 501, RIGHT INTO ARENA PARK DRIVE, LEFT INTO CHATSWORTH CIRCLE, RIGHT INTO MAIN STREET, INTO ROAD301, RIGHT INTO MOODHURST DRIVE, INTO COLLIER AVENUE, RIGHT INTO CHATSWORTH MAIN ROAD, INTO PELICAN DRIVE, LEFT INTO HAVENSIDE DRIVE, RIGHT INTO IMPALA DRIVE, RIGHT INTO HIGGINSON HIGHWAY, INTO GRIMBYS ROAD, LEFT INTO SOUTH COAST ROAD, RIGHT INTO SOUTHERN FREEWAY, LEFT INTO MOORE ROAD, RIGHT INTO WARWIC AVENUE, RIGHT INTO ALICE STREET, RIGHT INTO SOUTH COAST ROAD, RIGHT INTO PINE STREET RANK NO84 OR ALTERNATIVELY INTO ALBERT STREET, THEN LEFT INTO PRINCE EDWARD STREET INTO SAWAY, RIGHT INTO PINE STREET RANK NO84 OR ALTERNATIVELY INTO ALBERT STREET, AND RETURN ALONG THE FORWARD ROUTE IN REVERSE.				
12.3	RIGHT BHAKTIV INTO ERICA AVE	22064X22064X00050284 - CHATSWORTH TOWN CENTRE TO CHATSWORTH RIGHT BHAKTIVEDANTA SWAMI CIRCLE, RIGHT INTO MAIN STREET, DIRECT INTO FLORENCE NIGHTINGALE DRIVE, LEFT INTO SUNSET AVENUE, LEFT INTO ERICA AVENUE, RIGHT INTO SYRINGA AVENUE, LEFT INTO WOOHURST DRIVE, RIGHT INTO COLLIER AVENUE, LEFT INTO CHATSWORTH MAIN ROAD, AND PROCEED TO LOTUS GARAGE AND RETURN ALONG THE FORWARD ROUTE IN REVERSE TO CHECKERS CENTRE IN JOYHURST STREET.			
12.4	22064X22064X00	0050285 - CHATSWORTH TO CHATSWORTH			
	BULL-BULL DRIV	RIGHT INTO JOYHURST STREET, RIGHT INTO CHATSWORTH CIRCLE, LEFT INTO CROFTDENE DRIVE, RIGHT INTO SILVERGLEN DRIVE, DIRECT INTO BULL-BULL DRIVE, LEFT INTO HAVENSIDE DRIVE, LEFT INTO SUMMERFIELD ROAD, LEFT INTO PELICAN DRIVE, LEFT INTO SILVERGLEN DRIVE, AND PROCEED INTO SILVERGLEN SHOPPING MALL AND RETURN ALONG THE FORWARD ROUTE IN REVERSE TO CHECKERS IN JOYHURST STREET.			
12.5	22064X21004R00	22064X21004R00050286 - FROM CHECKERS CENTRE IN JOYHURST STREET IN CHATSWORTH, TO DURBAN:			
	FROM CHECKERS CENTRE IN JOYHURST STREET, CHATSWORTH, RIGHT INTO MAIN STREET, LEFT INTO CHATSDENE STREET, RIGHT INTO FLORENCI NIGHTINGALE DRIVE, LEFT INTO HIGGINSON HIGHWAY, RIGHT INTO CROSSMOOR DRIVE, LEFT INTO MOORCROSS DRIVE, LEFT INTO ROAD1124 UP UNTIL THE CORNER WITH KLAARWATER DRIVE, AND RETURN ALONG ROAD1124, LEFT INTO MOORCROSS DRIVE, INTO ARENA PARK DRIVE, RIGHT INTO MOORTON DRIVE, LEFT INTO ROAD 751, LEFT INTO ROAD 701, RIGHT INTO 702, RIGHT INTO ROAD 502, LEFT INTO ROAD 501, RIGHT INTO ROAD 501, RIGHT INTO ADB 502, LEFT INTO ROAD 501, RIGHT INTO CHATSWORTH CIRCLE, RIGHT INTO MAIN STREET, INTO ROAD301, RIGHT INTO WOODHURST DRIVE, INTO COLLIER AVENUE, RIGHT INTO CHATSWORTH MAIN ROAD, INTO PELICAN DRIVE, LEFT INTO HAVENSIDE DRIVE, RIGHT INTO IMPALA DRIVE, RIGHT INTO COLLIER AVENUE, RIGHT INTO CHATSWORTH MAIN ROAD, LEFT INTO SOLTH COAST ROAD, RIGHT INTO SOUTHERN FREEWAY, LEFT INTO MOORE ROAD, RIGHT INTO WARWICI AVENUE, RIGHT INTO ALICE STREET, RIGHT INTO SOLDHERS WAY, RIGHT INTO SOUTHERN FREEWAY, LEFT INTO MOORE ROAD, RIGHT INTO WARWICI AVENUE, RIGHT INTO ALICE STREET, RIGHT INTO SOLDHERS WAY, RIGHT INTO PINE STREET RANK N084 OR ALTERNATIVELY INTO ALBERT STREET, THEN LEFT INTO PRINCE EDWARD STREET INTO RANK 116 AND RETURN ALONG PRINCE ALFRED, INTO SMITH STREET, INTO SOUTHERN FREEWAY AND RETURN ALONG THE FORWARD ROUTE IN REVERSE.				
12.6	FROM RANK NO CIRCLE, LEFT IN INTO MOORTON MOORCROSS D	22064X22064X00050290 - CHATSWORTH CIRCLE TO CHATSWORTH RIDGE CENTRE FROM RANK NO. 80 AT R. K. KHANS HOSPITAL IN CHATSWORTH CIRCLE TO CHATSWORTH RIDGE CENTRE IN LINK ROAD, LEFT INTO CHATSWORTH CIRCLE, LEFT INTO CROFTDENE DRIVE, RIGHT INTO MONTDENE DRIVE, LEFT INTO ROAD 702, LEFT INTO ROAD 701, RIGHT INTO ROAD 751, RIGHT INTO MOORTON DRIVE, LEFT INTO ARENA PARK DRIVE, DIRECT INTO MOORCROSS DRIVE, RIGHT INTO CROSSMOOR DRIVE, LEFT INTO MOORCROSS DRIVE, RIGHT INTO KLAARWATER ROAD, RIGHT INTO LINK ROAD, PROCEED TO CHATSWORTH RIDGE CENTRE AND RETURN ALONG THE FORWARD ROUTE IN REVERSE TO R. K. KHANS HOSPITAL IN CHATSWORTH CIRCLE.			
12.7		0050291 - MONTFORD TO MONTFORD			
	RIGHT INTO NAT			NTO ROAD701, RIGHT INTO ROAD 702, RIGHT INTO ROAD 704, LONG THE FORWARD ROUTE IN REVERSE TO RANK NO.113 AT	
12.8	FROM RANK NO CHATSWORTH ( HAVENSIDE DRI TO R. K. KHAN H	20064X2202J000050289 - 6.CHATSWORTH TO MOBENI HEIGHTS FROM RANK NO 80 AT R. K. KHANS HOSPITAL IN CHATSWORTH CIRCLE TO MOBENI HEIGHTS SHOPPING CENTRE IN IMPALA DRIVE, RIGHT INTO CHATSWORTH CIRCLE, RIGHT INTO FLORENCE NIGHTINGALE DRIVE, RIGHT INTO WESTCLIFF DRIVE, DIRECT INTO PELICAN DRIVE, RIGHT INTO HAVENSIDE DRIVE, RIGHT INTO IMPALA DRIVE, INTO MOBENI HEIGHTS SHOPPING CENTRE AND RETURN ALONG THE FORWARD ROUTE IN REVERSE TO R. K. KHAN HOSPITAL IN CHATSWORTH CIRCLE.			
12.9	ROUTE 5 ( FROM BY THE TAXI AS	21004R21004R00050288 - RESTRICTIONS ROUTE 5 (FROM CHECKERS CENTRE IN JOYHURST STREET IN CHATSWORTH, TO DURBAN) IS LIMITED TO300 VEHICLES PER DAY TO BE IDENTIFIED BY THE TAXI ASSOCIATION BY MEANS OF AN OPERATIONAL SCHEDULE WHICH MUST BE SUBMITTED TO THE BOARD AND THE METRO POLICE ON A MONTHLY BASIS OR WHEN A CHANGE OCCURS.			

×.				
		transport		GAZETTE
		Department: Transport		LGKZNG22-2019-AUG
	AUGULAUME SALITE	Province of KwaZulu-Natal		REGION: ALL
1)	Application Nun	<b>1ber:</b> APP0115178	2)	Gazette Number: LGKZNG22-2019-AUG
	Applicant: MA S ID NO. 66102451 Association: CH		4)	Applicant Address: 174 ROAD 701 MONTFORD DURBAN KWA-ZULU NATAL 4092
	Existing Licence ID NO. NOT APP	Holder: NOT APPLICABLE LICABLE	6)	Existing Licence Holder Address: NOT APPLICABLE
7)	Type of applicat	ion: NEW OPERATING LICENCE	8)	Operating Licence Number: LGKZN1203001196
	Vehicle Type: M		10)	1 X 9-16 (SEATED) + 0 (STANDING)
, ·	Region: NINGIZI			
12.1	FROM PRIVATE JOYHURST STRI LEFT INTO ROAL INTO CROSSMO CENTRE AND RE	EET, TURN RIGHT INTO CHATSWORTH CIRCLE, LEFT INTO ( ) 701, RIGHT INTO ROAD 751, RIGHT INTO MOORTON DRIVE OR DRIVE, LEFT INTO MOORCROSS DRIVE, RIGHT INTO KLJ ETURN ALONG THE SAME ROUTE TO CHECKERS CENTRE IN	CROFTDI , LEFT IN ARWAT I JOYHU	
12.2	22064X21004R00	0050287 - CHECKERS CENTRE IN JOYHURST STREET IN CHA	TSWOR	TH, TO DURBAN:
	FROM CHECKERS CENTRE IN JOYHURST STREET, CHATSWORTH, RIGHT INTO MAIN STREET, LEFT INTO CHATSDENE STREET, RIGHT INTO FLORENC, NIGHTINGALE DRIVE, LEFT INTO HIGGINSON HIGHWAY, RIGHT INTO CROSSMOOR DRIVE, LEFT INTO MOORCROSS DRIVE, LEFT INTO ROAD1124 UP UNTIL THE CORNER WITH KLAARWATER DRIVE, AND RETURN ALONG ROAD1124, LEFT INTO MOORCROSS DRIVE, INTO ARENA PARK DRIVE, AND RETURN ALONG ROAD1124, LEFT INTO MOORCROSS DRIVE, INTO ROAD 501, RIGHT INTO ARENA PARK DRIVE, LEFT INTO CHATSWORTH CIRCLE, RIGHT INTO ROAD 701, RIGHT INTO 702, RIGHT INTO ROAD 502, LEFT INTO ROAD 501, RIGHT INTO ARENA PARK DRIVE, LEFT INTO CHATSWORTH CIRCLE, RIGHT INTO MAIN STREET, INTO ROAD301, RIGHT INTO WOODHURST DRIVE, INTO COLLIER AVENUE RIGHT INTO CHATSWORTH MAIN ROAD, INTO PELICAN DRIVE, LEFT INTO HAVENSIDE DRIVE, RIGHT INTO IMPLAL DRIVE, RIGHT INTO HIGGINSON HIGHWAY, INTO GRIMBYS ROAD, LEFT INTO SOUTH COAST ROAD, RIGHT INTO SOUTHERN FREEWAY, LEFT INTO MOORE ROAD, RIGHT INTO WARWIG AVENUE, RIGHT INTO ALICE STREET, RIGHT INTO SOUDH COAST ROAD, RIGHT INTO PINE STREET RANK N084 OR ALTERNATIVELY INTO ALBERT STREET, THEN LEFT INTO PRINCE EDWARD STREET INTO RANK 116 AND RETURN ALONG PRINCE ALFRED, INTO SMITH STREET, INTO SOUTHERN FREEWAY AND RETURN ALONG THE FORWARD ROUTE IN REVERSE.			
12.3	22064X22064X00050284 - CHATSWORTH TOWN CENTRE TO CHATSWORTH RIGHT BHAKTIVEDANTA SWAMI CIRCLE, RIGHT INTO MAIN STREET, DIRECT INTO FLORENCE NIGHTINGALE DRIVE, LEFT INTO SUNSET AVENUE, LEFT INTO ERICA AVENUE, RIGHT INTO SYRINGA AVENUE, LEFT INTO WOOHURST DRIVE, RIGHT INTO COLLIER AVENUE, LEFT INTO CHATSWORTH MAIN ROAD, AND PROCEED TO LOTUS GARAGE AND RETURN ALONG THE FORWARD ROUTE IN REVERSE TO CHECKERS CENTRE IN JOYHURST STREET.			
12.4	22064X22064X00	050285 - CHATSWORTH TO CHATSWORTH		
	RIGHT INTO JOYHURST STREET, RIGHT INTO CHATSWORTH CIRCLE, LEFT INTO CROFTDENE DRIVE, RIGHT INTO SILVERGLEN DRIVE, DIRECT INTO BULL-BULL DRIVE, LEFT INTO HAVENSIDE DRIVE, LEFT INTO SUMMERFIELD ROAD, LEFT INTO PELICAN DRIVE, LEFT INTO SILVERGLEN DRIVE, AND PROCEED INTO SILVERGLEN SHOPPING MALL AND RETURN ALONG THE FORWARD ROUTE IN REVERSE TO CHECKERS IN JOYHURST STREET.			LEFT INTO PELICAN DRIVE, LEFT INTO SILVERGLEN DRIVE, AND ROUTE IN REVERSE TO CHECKERS IN JOYHURST STREET.
12.5		0050286 - FROM CHECKERS CENTRE IN JOYHURST STREET		
	FROM CHECKERS CENTRE IN JOYHURST STREET, CHATSWORTH, RIGHT INTO MAIN STREET, LEFT INTO CHATSDENE STREET, RIGHT INTO FLORENCI NIGHTINGALE DRIVE, LEFT INTO HIGGINSON HIGHWAY, RIGHT INTO CROSSMOOR DRIVE, LEFT INTO MOORCROSS DRIVE, LEFT INTO MOAD124 UP UNTIL THE CORNER WITH KLAARWATER DRIVE, AND RETURN ALONG ROAD124, LEFT INTO MOORCROSS DRIVE, INTO RENA PARK DRIVE, RIGHT INTO MOORTON DRIVE, LEFT INTO ROAD 751, LEFT INTO ROAD 701, RIGHT INTO 702, RIGHT INTO ROAD 502, LEFT INTO ROAD 501, RIGHT INTO ARENA PARK DRIVE, LEFT INTO CHATSWORTH CIRCLE, RIGHT INTO ROAD 701, RIGHT INTO 702, RIGHT INTO ROAD 502, LEFT INTO ROAD 501, RIGHT INTO ARENA PARK DRIVE, LEFT INTO CHATSWORTH CIRCLE, RIGHT INTO ROAD 701, RIGHT INTO ROAD301, RIGHT INTO WOODHURST DRIVE, INTO COLLIER AVENUE, RIGHT INTO CHATSWORTH MAIN ROAD, INTO PELICAN DRIVE, LEFT INTO HAVENSIDE DRIVE, RIGHT INTO MOORE ROAD, RIGHT INTO SOUTH COAST ROAD, RIGHT INTO SOUTHERN FREEWAY, LEFT INTO MOORE ROAD, RIGHT INTO SOUTH COAST ROAD, RIGHT INTO SOUTHERN FREEWAY, LEFT INTO MOORE ROAD, RIGHT INTO SOUTH COAST ROAD, RIGHT INTO SOUTHERN FREEWAY, LEFT INTO MOORE ROAD, RIGHT INTO SOUTH COAST ROAD, RIGHT INTO SOUTHERN FREEWAY, LEFT INTO MOORE ROAD, RIGHT INTO SOUTH COAST ROAD, RIGHT INTO SOUTHERN FREEWAY, LEFT INTO MOORE ROAD, RIGHT INTO SOUTH COAST ROAD, RIGHT INTO SOUTHERN FREEWAY, LEFT INTO MOORE ROAD, RIGHT INTO SOUTH COAST ROAD, RIGHT INTO SOUTHERN FREEWAY, LEFT INTO MOORE ROAD, RIGHT INTO ALBERT STREET, THEN LEFT INTO PRINCE EDWARD STREET INTO RANK 116 AND RETURN ALONG PRINCE ALFRED, INTO SMITH STREET, INTO SOUTHERN FREEWAY AND RETURN ALONG THE FORWARD ROUTE IN REVERSE.			
12.6	22064X22064X00050290 - CHATSWORTH CIRCLE TO CHATSWORTH RIDGE CENTRE FROM RANK NO. 80 AT R. K. KHANS HOSPITAL IN CHATSWORTH CIRCLE TO CHATSWORTH RIDGE CENTRE IN LINK ROAD, LEFT INTO CHATSWORTH CIRCLE, LEFT INTO CROFTDENE DRIVE, RIGHT INTO MONTDENE DRIVE, LEFT INTO ROAD 702, LEFT INTO ROAD 701, RIGHT INTO ROAD 751, RIGHT INTO MOORTON DRIVE, LEFT INTO ARENA PARK DRIVE , DIRECT INTO MOORCROSS DRIVE, RIGHT INTO CROSSMOOR DRIVE, LEFT INTO MOORCROSS DRIVE, RIGHT INTO KLAARWATER ROAD, RIGHT INTO LINK ROAD, PROCEED TO CHATSWORTH RIDGE CENTRE AND RETURN ALONG THE FORWARD ROUTE IN REVERSE TO R. K. KHANS HOSPITAL IN CHATSWORTH CIRCLE.			
12.7	22064S22064S00	050291 - MONTFORD TO MONTFORD		
	RIGHT INTO NAT MONTFORD SHO	URE RESERVE ROAD, PROCEED TO SEVEN TANKS AND RE OPPING COMPLEX.	S, LEFT I TURN A	NTO ROAD701, RIGHT INTO ROAD 702, RIGHT INTO ROAD 704, LONG THE FORWARD ROUTE IN REVERSE TO RANK NO.113 AT
12.8	22064X2202J000050289 - 6.CHATSWORTH TO MOBENI HEIGHTS FROM RANK NO 80 AT R. K. KHANS HOSPITAL IN CHATSWORTH CIRCLE TO MOBENI HEIGHTS SHOPPING CENTRE IN IMPALA DRIVE, RIGHT INTO CHATSWORTH CIRCLE, RIGHT INTO FLORENCE NIGHTINGALE DRIVE, RIGHT INTO WESTCLIFF DRIVE, DIRECT INTO PELICAN DRIVE, RIGHT INTO HAVENSIDE DRIVE, RIGHT INTO IMPALA DRIVE, INTO MOBENI HEIGHTS SHOPPING CENTRE AND RETURN ALONG THE FORWARD ROUTE IN REVERSE TO R. K. KHAN HOSPITAL IN CHATSWORTH CIRCLE.			ESTCLIFF DRIVE, DIRECT INTO PELICAN DRIVE, RIGHT INTO
12.9	ROUTE 5 ( FROM BY THE TAXI AS			DURBAN) IS LIMITED TO 300 VEHICLES PER DAY TO BE IDENTIFIED ST BE SUBMITTED TO THE BOARD AND THE METRO POLICE ON A

		<b>transport</b> Department: Transport		GAZETTE LGKZNG22-2019-AUG REGION: ALL	
	ANNUAL SALAR	Province of KwaZulu-Natal			
1)	••	<b>nber:</b> APP0115193	2)	Gazette Number: LGKZNG22-2019-AUG	
3)	Applicant: M Mi ID NO. 9505015 Association: DA		4)	Applicant Address: 2609 MILKY WAY ROAD MPOLWENI PINETOWN KWA-ZULU NATAL 3610	
5)	Existing Licenc ID NO. 6608175	e Holder: TN MKHIZE 355084	6)	Existing Licence Holder Address: PO BOX 1728 PINETOWN KWA ZULU NATAL KWA-ZULU NATAL 3600	
7)	Type of applica	tion: DECEASED TRANSFER	8)	Operating Licence Number: LGKZN1503001217	
9)	Vehicle Type: M		10)	1 X 15 (SEATED) + 0 (STANDING)	
11)	Region: DURBA				
12.1	2206NB2206RK0	00047938 - DASSENHOEK TO PINETOWN VIA GERMAN	Y.		
	RICHMOND RO/	AD THEN TURN LEFT INTO GLENUEGIE ROAD, TURN R	IGHT INTO LAU	I LEFT INTO OLD RICHMOND ROAD M WHICH BECOMES JTH AND THEN LEFT INTO CROMPTON STREET, TURN LEFT INTO E AND LEFT INTO NEW GERMANY SHOPPING CENTRE.	
	RETURN:				
	SHEPSTONE RO	DAD AND RIGHT INTO CROMPTON PROCEED AND TUR	N RIGHT INTO	ENUE AND THEN RIGHT INTO ESCOMBE ROAD, LEFT INTO OLD MAIN ROAD THEN LEFT INTO ANDERSON STREET TAXI RANK D M1 THEN THE REST IS THE SAME AS FORWARD ROUTE.	
12.2	2206NB21004R0	0047939 - DASSENHOEK TO DURBAN			
	ROAD, TURN RI	HOEK TAXI RANK INTO MILKY WAY, PROCEED STRAIG GHT ONTO THE N3 FREE WAY RAMP TOWARDS DURB RKET ROAD AND RIGHT AGAIN INTO SERVICE ROAD T	AN, PROCEED	LEFT INTO OLD RICHMOND ROAD M WHICH BECOMES RICHMOND ALONG OLD DUTCH ROAD WHICH BECOMES ALICE STREET THEN D TO UNIVERSITY AVENUE RANK NO98	
	PROCEED ONT		WAY AND TU	IGHT INTO ALIWAL ROAD THEN INTO CANON GATE ROAD AND RN LEFT INTO RICHMOND ROAD MI WHICH BECOMES OLD S FORWARD ROUTE.	
12.3	2206NB2206R40	0047940 - DASSENHOEK TO WESTMEAD VIA MARIANR	RIDGE, KTT, NP	A AND SURPRISE FARM.	
	SWANFIELD RO	FROM: DASSENHOEK TAXI RANK PROCEED ALONG MULKY AND TURN LEFT INTO MI WHICH BECOMES RICHMOND ROAD, TURN LEFT INTO SWANFIELD ROAD, LEFT INTO AUBREY ROAD THEN LEFT INTO GILITS ROAD AND LEFT INTO WESTMEAD TAXI STOP.			
	WAY AND PROC	CEED TO DASSENHOEK.	, RIGHT INTO F	RICHMOND ROAD, WHICH BECOMES MI, TURN RIGHT INTO MILKY	
12.4	1. PASSENGER 2. ON INBOUND RANK.	2206NB2206NB00048583 - CONDITIONS: 1. PASSENGERS MAY BE PICKED UP AND/OR SET DOWN ONLY AT DESIGNATED TAXI RANKS OR TAXI STOPS, WHICH EXCLUDE BUS STOPS. 2. ON INBOUND TRIP TO DURBAN, NO PASSENGERS MAY BE PICKED UP END ROUTE FROM ENTERING N8, UNTIL REACHING UNIVERSITY AVENUE TAXI RANK.			
	4. ENTRY OR RA MUST BE SUPP 5. WITHOUT HA	LIED TO THE BOARD. VING ENTERED INTO AN AGREEMENT WITH OTHER OI	VITHOUT THE V	WRITTEN PERMISSION OF THE LANDLORD, A COPY OF WHICH	
	ACT 22 OF 2000, THE PICKING UP OR SETTING DOWN OF PASSENGERS ON SUCH ROUTE IS NOT PERMITTED. A COPY OF SUCH AGREEMENT MUST B SUPPLIED TO THE BOARD. 6. AT RANKS, WHETHER ON-STREET OR OFF-STREET, ONLY THE TAXIS THAT CAN BE ACCOMMODATED IN THE DEMARCATED AREA MAY OCCUPY TH RANK, EXCESS VEHICLES MUST HOLD ELSEWHERE.				

		<b>transport</b> Department: Transport		GAZETTE LGKZNG22-2019-AUG
	CARSONALINE STATE	Province of KwaZulu-Natal		REGION: ALL
1)	Application Nur	nber: APP0115204	2)	Gazette Number: LGKZNG22-2019-AUG
3)	Applicant: GM J ID NO. 59060857 Association: DA		4)	Applicant Address: P.O.BOX 25409 PANIKEN PINETOWN 3601
5)	Existing Licence ID NO. NOT APP	e Holder: NOT APPLICABLE PLICABLE	6)	Existing Licence Holder Address: NOT APPLICABLE
7)	Type of applicat	ion: NEW OPERATING LICENCE	8)	Operating Licence Number: LGKZN1503000163
9)	Vehicle Type: M	INIBUS	10)	1 X 15 (SEATED) + 0 (STANDING)
11)	Region: DURBA	N WEST		
12.1	2206NB2206RK00047938 - DASSENHOEK TO PINETOWN VIA GERMANY. FROM DASSENHOEK TAXI RANK TURN LEFT INTO MILKY WAY, PROCEED AND TURN LEFT INTO OLD RICHMOND ROAD M WHICH BECOMES RICHMOND ROAD THEN TURN LEFT INTO GLENUEGIE ROAD, TURN RIGHT INTO LAUTH AND THEN LEFT INTO CROMPTON STREET, TURN LEFT INTO SHEPSTONE ROAD, RIGHT INTO ESCOMBE ROAD AND LEFT INTO CHELSEA AVENUE AND LEFT INTO NEW GERMANY SHOPPING CENTRE. RETURN: FROM NEW GERMANY DROP OFF/PICK UP POINT TURN RIGHT INTO CHELASEA AVENUE AND THEN RIGHT INTO ESCOMBE ROAD, LEFT INTO SHEPSTONE ROAD AND RIGHT INTO CROMPTON PROCEED AND TURN RIGHT INTO CHELASEA AVENUE AND THEN RIGHT INTO ESCOMBE ROAD, LEFT INTO SHEPSTONE ROAD AND RIGHT INTO CROMPTON PROCEED AND TURN RIGHT INTO CUD MAIN ROAD THEN LEFT INTO ANDERSON STREET TAXI RANK IN PINTONE NOAD AND RIGHT INTO CROMPTON PROCEED AND TURN RIGHT INTO ROAD MIT THEN LEFT INTO ANDERSON STREET TAXI RANK IN PINTOWN, TURN LEFT INTO ON MAIN ROAD WHICH BECOME RICHMOND ROAD MI THEN THE REST IS THE SAME AS FORWARD ROUTE.			
12.2	FROM DASSEN ROAD, TURN RI RIGHT INTO MA FROM RANK NO PROCEED ONTO	GHT ONTO THE N3 FREE WAY RAMP TOWARDS DUR RKET ROAD AND RIGHT AGAIN INTO SERVICE ROAD .98 UNIVERSITY AVENUE TURN RIGHT INTO LANCEF	BAN, PROCEED THEN PROCEED RS ROAD AND RI EE WAY AND TUP	GHT INTO ALIWAL ROAD THEN INTO CANON GATE ROAD AND RN LEFT INTO RICHMOND ROAD MI WHICH BECOMES OLD
12.3	FROM: DASSEN	0047940 - DASSENHOEK TO WESTMEAD VIA MARIAN NHOEK TAXI RANK PROCEED ALONG MULKY AND TL AD, LEFT INTO AUBREY ROAD THEN LEFT INTO GILI	IRN LEFT INTO I	M WHICH BECOMES RICHMOND ROAD, TURN LEFT INTO
		EAD TAXI STOP TURN RIGHT INTO SWANFIELD ROA EED TO DASSENHOEK.	D, RIGHT INTO F	RICHMOND ROAD, WHICH BECOMES MI, TURN RIGHT INTO MILKY

	<b>transport</b> Department:         Transport         Province of KwaZulu-Natal		GAZETTE LGKZNG22-2019-AUG REGION: ALL		
1)	Application Number: APP0115215	2)	Gazette Number: LGKZNG22-2019-AUG		
3)	Applicant: EM SITHOLE ID NO. 7308075331082 Association: HLUHLUWE L.AND L.DIST. TAXI OWNERS ASS.	4)	Applicant Address: PO BOX 244 HLUHLUWE KWAZULU-NATAL 3935		
5)	Existing Licence Holder: NOT APPLICABLE ID NO. NOT APPLICABLE	6)	Existing Licence Holder Address: NOT APPLICABLE		
7)	Type of application: NEW OPERATING LICENCE	8)	Operating Licence Number: LKNKZN0120884		
9)	Vehicle Type: MINIBUS	10)	1 X 13 (SEATED) + 0 (STANDING)		
11)	Region: UMKHANYAKUDE				
12.1	2207TM22074410051954 - HLUHLUWE TO MTUBATUBA				
	FROM HLUHLUWE TOWN, TURN RIGHT INTO R22 ROAD, PASS MKONGE FA CHARTERS CREEK, SHIKISHELA AREA, TURN LEFT ONTO R618 ROAD TO N				
12.2	2207TM2207XJ10051955 - HLUHLUWE TO EMPANGENI				
	FROM HLUHLUWE TURN RIGHT ONTO R22 ROAD PASS MKONGE FARM, TU MBONAMBI AREA, TURN RIGHT ONTO D249 NSELENI ROAD, PROCEED ON RIVER, TURN RIGHT ONTO R102 ROAD, PASS EMPANGENI RAIL AND BACK	TO D342			
12.3	2207TM2206LS10051956 - HLUHLUWE TO DURBAN FROM HLUHLUWE TOWN, USING THE SAME ROUTE AS ABOVE ON N2 ROAD, PASS EMPANGENI RAIL, DLANGEZWA, ON R102 ROAD PASS MTHUNZINI TURN LEFT ONTO R66 ROAD, GINGINDLOVU PROCEED TO DOKODWENI, TURN RIGHT ONTO N2 ROAD, TURN LEFT TO TUGELA PLAZA AND RIGHT ONTO 258 ROAD MADADENI, PROCEED TO N2 ROAD, TURN RIGHT ONTO R74 ROAD, TURN RIGHT ONTO D233 ROAD, PROCEED ONTO R102 ROAD, PASS ESHAKA VILLAGE, PROCEED ONTO M4 ROAD BALLITO, PROCEED ONTO N2 ROAD, PASS M43 ROAD TONGAAT.				
12.4	2207TM2207TM00051957 - HLUHLUWE TO MKUZE FROM HLUHLUWE TOWN, TURN ONTO R22 ROAD, TURN LEFT ONTO N2 RO TAXI RANK AND BACK.	DAD, PAS	S NGWENI, MHLOSINGA, BAYALA, TURN RIGHT ONTO TO MKHUZE		
12.5	2207TM1205GJ10051958 - HLUHLUWE TO JOHHANESBURG FROM HLUHLUWE TOWN, TURN RIGHT ONTO R22 ROAD, TURN RIGHT ON ROAD, PASS EMELO, BETHAL, KINROSS, LEANDRA, TURN LEFT ONTO R29 PLAZA, PROCEED AND PASS GERMISTON, TURN LEFT ONTO N& ROAD, TU STREET, TURN RIGHT ONTO DEVILLIERS STREET, LEFT ONTO WANDEREF	ROAD, T	URN RIGHT ONTO N17 ROAD, PASS SPRINGS, BRAKPAN TOLL ONTO N17 ROAD PASS CLEVELAND, TURN LEFT ONTO RISSIK		
12.6	2207TM22074410051954 - HLUHLUWE TO MTUBATUBA				
	FROM HLUHLUWE TOWN, TURN RIGHT INTO R22 ROAD, PASS MKONGE FA CHARTERS CREEK, SHIKISHELA AREA, TURN LEFT ONTO R618 ROAD TO M				
12.7	2207TM2207XJ10051955 - HLUHLUWE TO EMPANGENI				
	FROM HLUHLUWE TURN RIGHT ONTO R22 ROAD PASS MKONGE FARM, TURN LEFT ONTO N2 ROAD PROCEED TO MTUBA, KWAMSANE, MFOLOZI, MBONAMBI AREA, TURN RIGHT ONTO D249 NSELENI ROAD, PROCEED ONTO D342 ROAD, RICHARDSBAY, TURN RIGHT ONTO N2 ROAD, PASS NSEZI RIVER, TURN RIGHT ONTO R102 ROAD, PASS EMPANGENI RAIL AND BACK.				
12.8	2207TM2206LS10051956 - HLUHLUWE TO DURBAN FROM HLUHLUWE TOWN, USING THE SAME ROUTE AS ABOVE ON N2 ROAD, PASS EMPANGENI RAIL, DLANGEZWA, ON R102 ROAD PASS MTHUNZINI TURN LEFT ONTO R66 ROAD, GINGINDLOVU PROCEED TO DOKODWENI, TURN RIGHT ONTO N2 ROAD, TURN LEFT TO TUGELA PLAZA AND RIGHT ONTO 258 ROAD MADADENI, PROCEED TO N2 ROAD, TURN RIGHT ONTO R74 ROAD, TURN RIGHT ONTO D233 ROAD, PROCEED ONTO R102 ROAD, PASS ESHAKA VILLAGE, PROCEED ONTO M4 ROAD BALLITO, PROCEED ONTO N2 ROAD, PASS M3 ROAD TONGAAT.				
12.9	2207TM2207TM00051957 - HLUHLUWE TO MKUZE FROM HLUHLUWE TOWN, TURN ONTO R22 ROAD, TURN LEFT ONTO N2 ROAD, PASS NGWENI, MHLOSINGA, BAYALA, TURN RIGHT ONTO TO MKHUZE TAXI RANK AND BACK.				
12.10					

		<b>transport</b> Department: Transport		GAZETTE LGKZNG22-2019-AUG	
	ALLOWING SAUK	Province of KwaZulu-Natal		REGION: ALL	
)	Application Num	nber: APP0115220	2)	Gazette Number: LGKZNG22-2019-AUG	
3)	Applicant: BM N ID NO. 78120508 Association: HL		4)	Applicant Address: PO BOX 211 HLUHLUWE 3960	
5)	Existing Licence ID NO. 75051656	e Holder: NR THWALA 554089	6)	Existing Licence Holder Address: PO BOX 211 HLUHLUWE	
				3960	
')	Type of applicat LICENCE	ion: DECEASED TRANSFER AND NEW OPERATING	8)	Operating Licence Number: LGKZN0603000021	
))	Vehicle Type: M	NIBUS	10)	1 X 15 (SEATED) + 0 (STANDING)	
11)	Region: UMKHA	NYAKUDE			
12.1	FROM HLUHLUW			N LEFT ONTO N2 ROAD, PASS BUSHLANDS AREA, MFEKAYI, BA TOWN TAXI RANK AND RETURN USING THE SAME ROUTE.	
12.2	2207TM2207XJ10051955 - HLUHLUWE TO EMPANGENI FROM HLUHLUWE TURN RIGHT ONTO R22 ROAD PASS MKONGE FARM, TURN LEFT ONTO N2 ROAD PROCEED TO MTUBA, KWAMSANE, MFOLOZI, MBONAMBI AREA, TURN RIGHT ONTO D249 NSELENI ROAD, PROCEED ONTO D342 ROAD, RICHARDSBAY, TURN RIGHT ONTO N2 ROAD, PASS NSEZI RIVER, TURN RIGHT ONTO R102 ROAD, PASS EMPANGENI RAIL AND BACK.				
12.3	2207TM2206LS10051956 - HLUHLUWE TO DURBAN FROM HLUHLUWE TOWN, USING THE SAME ROUTE AS ABOVE ON N2 ROAD, PASS EMPANGENI RAIL, DLANGEZWA, ON R102 ROAD PASS MTHUNZINI TURN LEFT ONTO R66 ROAD, GINGINDLOVU PROCEED TO DOKODWENI, TURN RIGHT ONTO N2 ROAD, TURN LEFT TO TUGELA PLAZA AND RIGHT ONTO 258 ROAD MADADENI, PROCEED TO N2 ROAD, TURN RIGHT ONTO R74 ROAD, TURN RIGHT ONTO D233 ROAD, PROCEED ONTO R102 ROAD, PASS ESHAKA VILLAGE, PROCEED ONTO M4 ROAD BALLITO, PROCEED ONTO N2 ROAD, TASS M43 ROAD TONGAAT.				
12.4			AD, PAS	S NGWENI, MHLOSINGA, BAYALA, TURN RIGHT ONTO TO MKHUZE	
12.5	FROM HLUHLUW ROAD, PASS EM PLAZA, PROCEE	ELO, BETHAL, KINROSS, LEANDRA, TURN LEFT ONTO R29 R	OAD, TUN LEFT	AD, PASS MKUZE, PONGOLA, PIET RETIEF, PROCEED ONTO R29 JRN RIGHT ONTO N17 ROAD, PASS SPRINGS, BRAKPAN TOLL ONTO N17 ROAD PASS CLEVELAND, TURN LEFT ONTO RISSIK T. ENTERING PARK CITY RANK AND RETLIRN	

		<b>transport</b> Department: Transport Province of KwaZulu-Natal		GAZETTE LGKZNG22-2019-AUG REGION: ALL
1)	Application Nun	nber: APP0115225	2)	Gazette Number: LGKZNG22-2019-AUG
3)	Applicant: TF No ID NO. 54050104 Association: MF		4)	Applicant Address: 2208 MPUMUZA LOCATION VULINDLELA KWA-ZULU NATAL 3201
5)	Existing Licence ID NO. NOT APP	Holder: NOT APPLICABLE LICABLE	6)	Existing Licence Holder Address: NOT APPLICABLE
7)	Type of applicat	ion: NEW OPERATING LICENCE	8)	Operating Licence Number: LGKZN0403001074
9)	Vehicle Type: M	NIBUS TAXI	10)	1 X 9-16 (SEATED) + 0 (STANDING)
11)	Region: UMGUN	GUNDLOVU		
12.1	22068C2100H300	0049328 - MPUMUZA TO PIETERMARITZBURG		
	FROM LADUMA <sup>-</sup> STREET, LEFT IN STREET.	TERMINUS ON DISTRICT ROAD D1131 INTO CALUZA I ITO RETIEF STREET RIGHT INTO PIETERMARITZ STF	ROAD, LEFT INTO REET TO SELGRO	D ROAD MR & INTO EDENDALE ROAD, RIGHT INTO LONGMARKET O TERMINUS AT CORNER PIETERMARITZ STREET AND BOSHOFF
				R WEST AN PIETERMARITZ STREETS INTO WEST STREET, RIGHT ZA ROAD INTO DISTRICT ROAD D 1131 TO LADUMA TERMINUS.
12.2	2206972100H300	049329 - MVUBUKAZI / PAYIPHINI TO PIETERMARITZ	BURG	
	INBOUND ROUT	Ε.		
		ZI / PAYIPHINI TERMINUS INTO DISTRICT ROAD D11 VALK, INTO BERG STREET TO TERMINUS AT CNR OF		M ROAD INTO LAFFAN ROAD LEFT INTO NEVILLE ROAD RIGHT RG STREETS.
	OUTBOUND ROL	JTE.		
	FROM BERG STR NEVILLE ROAD,	REET TERMINUS INTO RETIEF STREET INTO PIETER RIGHT INTO LAFFAN ROAD INTO MORCOM ROAD IN	MARITZ STREET TO DISTRICT RO	RIGHT INTO PINE STREET RIGHT INTO MAYORS WALK, LEFT INTO AD D 1135 TO TERMINUS AT MVUBUKAZI / PAYIPHINI.

		<b>transport</b> Department: Transport Province of KwaZulu-Natal		GAZETTE LGKZNG22-2019-AUG REGION: ALL
1)	Application Num	iber: APP0115269	2)	Gazette Number: LGKZNG22-2019-AUG
3)	Applicant: ZV NO ID NO. 76080804 Association: CL/		4)	Applicant Address: 286 KENNEDY RD CLARE ESTATE 4091
5)	Existing Licence ID NO. NOT APP	Holder: NOT APPLICABLE LICABLE	6)	Existing Licence Holder Address: NOT APPLICABLE
7)	Type of applicat	ion: NEW OPERATING LICENCE	8)	Operating Licence Number: NOTAVAILABLE
9)	Vehicle Type: MI	NIBUS	10)	1 X 15 (SEATED) + 0 (STANDING)
11)	Region: DURBA	N CENTRAL		
12.1	RETURN TRIP. FROM APPROVE TURN RIGHT INT DETAILED IN THI RESTRICTIONS ( NO PICKING UP ( NO PICKING UP (	'O LEOPOLD STREET INTO CANNONGATE ROAD, RIGHT T E FORWARD TRIP. CLARE ESTATE TAXI ASSOCIATION. OF PASSENGERS ON THE FORWARD JOURNEY AT THE C OF PASSENGERS ON RETURN JOURNEY AT THE CORNE!	O JOIN NB	
12.2	<ul> <li>2206LS2206LS00053495 - CLARE ESTATE TO DURBAN</li> <li>CLARE ROAD TO DURBAN.</li> <li>1.1. FROM APPROVED TAXI RANK ON CLARE ROAD WHICH BECOMES RANDLES ROAD, LEFT INTO WESTERN FREEWAY, TURN LEFT INTO BEREA ROAD NORTH AND INTO OLD DUTCH ROAD, TO ALICE STREET, SOLDIERS WAY, LEFT INTO PINE STREET, RIGHT INTO ALBERT STREET, RIGHT INTO PRINCE EDWARD, LEFT INTO FIELD STREET, TURN LEFT INTO LEOPOLD STREET, TURN RIGHT INTO WARWICK AVENUE, TURN LEFT INTO ETNA LANE AND INTO PRINCE EDWARD TAXI RANK.</li> <li>1.2. FROM APPROVED TAXI RANK ON CLARE ROAD, PROCEED ON CLARE ROAD, TURN LEFT INTO QUARRY ROAD WEST, TURN AROUND AT THE INTERSECTION OF QUARRY ROAD WEST AND SPENCER STREET, TURN RIGHT INTO OFLAHERTY ROAD BECOMING CLARE ROAD, TURN RIGHT INTO FOREMAN ROAD, CIRCLE AROUND FOREMAN ROAD AND TURN RIGHT INTO CLARE ROAD, INTO RANDLES ROAD, LEFT INTO BY WESTERN FREEWAY, TURN LEFT INTO OLD DUTCH ROAD, TURN RIGHT INTO MARKET ROAD, TURN RIGHT INTO LEOPOLD STREET, TURN RIGHT INTO WARWICK AVENUE, TURN LEFT INTO ETNA ROAD AND INTO THE PINE STREET TAXI RANK.</li> </ul>			

		<b>transport</b> Department: Transport Province of KwaZulu-Natal		GAZETTE LGKZNG22-2019-AUG REGION: ALL
1)	Application Nun	nber: APP0115272	2)	Gazette Number: LGKZNG22-2019-AUG
3)	Applicant: A S M ID NO. 79082655 Association: NC	19089	4)	Applicant Address: P.O.BOX211 KWANGWANASE 3973
5)	Existing Licence ID NO. NOT APP	Bit Holder: NOT APPLICABLE	6)	Existing Licence Holder Address: NOT APPLICABLE
7)	Type of applicat	ion: NEW OPERATING LICENCE	8)	Operating Licence Number: NOTAVAILABLE
9)	Vehicle Type: M	OTORCAR	10)	1 X 6 (SEATED) + 0 (STANDING)
11)	Region: UMGUN	GUNDLOVU		
12.1	KZPRERC27957	56 - FROM 45 HOOP STREET TO POINTS WITHIN T	HE RADIUS OF 50	(FIFTY) KILOMETRES AND RETURN.

		<b>transport</b> Department: Transport Province of KwaZulu-Natal		GAZETTE LGKZNG22-2019-AUG REGION: ALL
1)	Application Nur	nber: APP0115273	2)	Gazette Number: LGKZNG22-2019-AUG
3)	Applicant: PS X ID NO. 56080953 Association: NC	310087	4)	Applicant Address: P O BOX 141099 MADADENI KWAZULU-NATAL 2951
5)	Existing Licence ID NO. NOT APF	e Holder: NOT APPLICABLE LICABLE	6)	Existing Licence Holder Address: NOT APPLICABLE
7)	Type of applicat	ion: NEW OPERATING LICENCE	8)	Operating Licence Number: NOTAVAILABLE
9)	Vehicle Type: O	THER	10)	1 X 0 (SEATED)
11)	Region: UTHUK	ELA		
12.1	KZPRERC2795805 - SCHOLARS AND THEIR PERSONAL EFFECTS: NO.1010 BLAAUWBOSCH TO VUMELANI PRIMARY SCHOOL DEPARTURE FROM BLAAUWBOSCH NO.1010 TURN RIGHT FROM THE GATE TO MADADENI ROAD, GO STRAIGHT TO MADADENI BREWERY AND TURN LEFT TO H39 MADADENI TO PICK UP THE FIRST LEARNER FROM HOUSE NO.240 H39 MADADENI AND MAKE A TURN TO THE MAIN ROAD AND GO STRAIGHT TO SECTION 6 USING THE MAIN ROAD TO HOUSE NO.210 6 MADADENI TO PICK A LEARNER. MAKE A U-TURN TO THE MAIN ROAD AND TURN RIGHT TO HOUSE NO.7272 SECTION 6 MADADENI PICK A LEARNER AND GO STRAIGHT TO THE MAIN ROAD AND TURN LEFT TO SECTION 4 MADADENI GOING TO HOUSE NO.D:10121 SECTION 4 MADADENI PICK A LEARNER AND PROCEED STRAIGHT TO HOUSE NO.D:10121 SECTION 4 MADADENI PICK A MOTHER LEARNER AND TURN LEFT AT CORNER TO SECTIONS MADADENI TO HOUSE NO.E8695 SECTION 5 MADADENI PICK A LEARNER. TURN LEFT AT THE CORNER TO THE LOCAL R.S TO SECTON2. MADADENI HOUSE NO.B1656 SECTION 2 MADADENI PICK A LEARNER PROCEED STRAIGHT TO HOUSE NO.B1732 SECTION 2 MADADENI MAKE A U TURN TO SIPHENI PRIMARY SCHOOL. MADADENI DROP SIPHENI LEARNER AND PROCEED TO VUMELANI PRIMARY SCHOOL MADADENI USING THE SAME ROAD TO DROP VUMELANI LEARNERS AND GO BACK HOME. IN THE AFTERNOON I DO THE SAME ROUTE BUT IN REVRESE AND FINISH MY WORK AT05H30.			

		<b>transport</b> Department: Transport Province of KwaZulu-Natal		GAZETTE LGKZNG22-2019-AUG REGION: ALL
1)	Application Nun	nber: APP0115277	2)	Gazette Number: LGKZNG22-2019-AUG
3)	Applicant: AJ DI ID NO. 59121805 Association: NC	64081	4)	Applicant Address: B1999 MASAKHANE RD CHAPPEIS SECTION SUNDUMBILI 4491
5)	Existing Licence ID NO. NOT APF	Holder: NOT APPLICABLE LICABLE	6)	Existing Licence Holder Address: NOT APPLICABLE
7)	Type of applicat	ion: NEW OPERATING LICENCE	8)	Operating Licence Number: NOTAVAILABLE
9)	Vehicle Type: O	THER	10)	1 X 0 (SEATED)
11)	Region: DURBA	N WEST		
12.1	B1999 MASAKH/ FROM 06:00 AM PROCEED PICK. ROAD, TURN LE INTO INEMBE RO SIHLAHLA ROAL INTO MKHAYA R THOKOZA ROAL VALLEY ROAD P AND DROP OFF TURN LEFT INTO CATHODUTCH F BUMBANANI RO PROCEED PICK. INTO LONG ROA INTO JOHNSTON SANDPOER RO/ INTO JOHNSTON SANDPOER RO/ INTO JOHNSTON SANDPOER RO/ INTO JOHNSTON SANDPOER RO/ INTO JOHNSTON READ ROAD PIC INTO JOHNSTON READ ROAD PIC INTO P459 PROC AT GIGI CENTRE	UP AT BRIDGE STOP, PROCEED TURN RIGHT INTO S FT INTO INHLAVA ROAD, PICK-UP AND TURN RIGHT II JAD, DROP OFF AT SONDONI GRARAGE FOR THE BU PICK-UP, LEFT INTO THOKOZA ROAD, RIGHT INTO S OAD, PICK-UP AND LEFT INTO MKHIWANE ROAD, LEF LEFT INTO SHAYAMOYA ROAD, PICK-UP, PROCEED ICK-UP AND TURN RIGHT INTO INTAKA ROAD AND LE FOR THE BUS TO PROCEED. FROM SONDONI RIGHT MANONO ROAD, PROCEED TURN LEFT INTO AMAJU OAD TURN OFF PROCEED AND TURN LEFT INTO AMAJU OAD TURN OFF PROCEED AND TURN LEFT INTO INE AD, PICK-UP PROCEED AND PICK-UP AT PASSAGE BU P AT SUNDUMBILI SCHOOL TURN LEFT INTO KON. D RIGHT INTO MATHEWS ROAD, LEFT INTO READ RC I ROAD, DROP OFF AT CHRISTIAN SCHOOL, U-TURN I D, PROCEED AND TURN LEFT INTO READ RC FROM MANDENI PRE-PRIMARY SCHOOL WHIMBREL F I ROAD, PICK-UP FROM CHRISTIAN SCHOOL U-TURN K-UP AT SQUIRES PRE-SCHOOL PROCEED AND TURN K-UP AT SQUIRES PRE-SCHOOL PROCEED AND TURN K-UP AT SQUIRES PRE-SCHOOL PROCEED AND TURN EED AND TURN LEFT INTO KKONJANE ROAD, DROP.	IYAVIKELWA R( NTO NCUNCU R S TO PROCEED IBONELO ROAE FT INTO NTUTHI PICK-UP AT AS EFT INTO SHIYA INTO NKONJAN IBA ROAD, PICK MBE ROAD, PICK MBE ROAD, PICK MBE ROAD, PICK MBE ROAD, RIC DAD, DROP OFF BACK INTO F JJ O, DROP-OFF AT CEED BACK TO ROAD TURN RIC AND PROCEED N RIGHT INTO N OFF AT SOND ED AND TURN L	GHT INTO SANDPIPER ROAD, LEFT INTO GREIG ROAD, TURN LEFT O ON FOHNSTON ROAD, TURN RIGHT INTO GREIG ROAD, LEFT INTO WATHEWS ROAD, LEFT INTO LONG ROAD TURN INTO R02, LEFT DNI PROCEED AND TURN RIGHT INTO MAFUNDA ROAD, DROP-OFF LEFT INTO MASAKHANE ROAD, DROP-OFF, PROCEED DROP OFF AT

	<b>transport</b> Department:         Transport         Province of KwaZulu-Natal		<b>GAZETTE</b> LGKZNG22-2019-AUG REGION: ALL	
1)	Application Number: APP0115278	2)	Gazette Number: LGKZNG22-2019-AUG	
3)	Applicant: MA MKHIZE ID NO. 7109105650081 Association: KWANDENGEZI TAXI OWNERS ASSOCIATION	4)	Applicant Address: 5545 LAMULA RD KWANDENGEZI KWA ZULU NATAL	
5)	Existing Licence Holder: NOT APPLICABLE ID NO. NOT APPLICABLE	6)	3610 Existing Licence Holder Address: NOT APPLICABLE	
7)	Type of application: NEW OPERATING LICENCE	8)	Operating Licence Number: NOTAVAILABLE	
9)	Vehicle Type: MINIBUS	10)	1 X 13 (SEATED) + 0 (STANDING)	
11)	Region: DURBAN WEST			
12.1	2206RK21004R00048106 - KWANDENGEZI TO DURBAN METRO FROM KWANDENGEZI TAXI RANK IN TOM-TOM ROAD, RIGHT INTO AND ALONG OLD MAIN ROAD, INTO THE M WHICH BEBOMCES HIGGINSON HIGHWAY IN AN EASTERLY DIRECTION AND PROCEED INTO GRIMSBY ROAD, INTO SOUTH COAST ROAD, INTO M, INTO UMBILO ROAD, INTO WARWICK AVENUE, INTO ALICE STREET, LEFT INTO LEOPOLD STREET AND PROCEED TO CANNONGATE TAXI RANK, AND RETURN TO KWANDE-NGEZI TAXI RANK GENERALLY ALONG THE SAME ROOUTE IN THE OPPOSITE DIRECTION. 2.2 FROM KWANDENGEZI TAXI RANK IN TOM-TOM ROAD, RIGHT INTO AND ALONG OLD RICHMOND ROAD (MIB18 WHICH BECOMES MR468), TURN LEFT INTO M1, PROCEED INTO AND ALONG RICHMOND ROAD TO THE ON-RAMP TO THE N, TURN RIGHT ONTO THE N3 AND PROCEED ALONG THE WESTERN FREEWAY (EAST) INTO OLD DUTCH ROAD, INTO ALICE STREET, INTO SOLDIERS' WAY, RIGHT INTO QUEEN STREET, INTO PINE STREET, INTO RUSSEL STREET, LEFT INTO LEOPOLD STREET AND PROCEED TO CANNONGATE TAXI RANK, AND RETURN TO KWANDE-NGEZI TAXI RANK GENERALLY ALONG THE SAME ROUTE IN THE OPPOSITE DIRECTION.			
12.2	2206RK2206RK00048105 - KWANDENGEZI TO PINETOWN FROM KWANDENGEZI TAXI RANK IN TOM-TOM ROAD, RIGHT INTO AND INTO THE M1, PROCEED INTO AND ALONG RICHMOND ROAD, INTO WE TURN RIGHT INTO ANDERSON STREET TAXI RANK IN PINETOWN, AND KWANDENGEZI TO NEW GERMANY AND RETURN: FROM KWANDENGER ROAD, TURN LEFT INTO THE M1, PROCEED INTO AND ALONG RICHMOI SHEPSTONE ROAD (M32), INTO ESTON ROAD AND PROCEED TO ANDE GLENUGIE ROAD, OLD MAIN ROAD INTO ANDERSON STREET AND RET	STMEAD ANE RETURN TO ZI TAXI RANK ND ROAD, INT RSON STREE	D BACK INTO RICHMOND ROAD, INTO AND ALONG OLD MAIN ROAD, KWANDENGEZI TAXI RANK AND RETURN USING THE SAME ROUTE. IN TOM-TOM ROAD, RIGHT INTO AND ALONG OLD RICHMOND FO AND ALONG OLD MAIN ROAD, INTO CROMPTON STREET, INTO T TAXI RANK ALONG CROMPTON STREET, LAUTH ROAD,	

		<b>transport</b> Department: Transport Province of KwaZulu-Natal		GAZETTE LGKZNG22-2019-AUG REGION: ALL
1)	Application Nur	nber: APP0115280	2)	Gazette Number: LGKZNG22-2019-AUG
3)	Applicant: KETS ID NO. 69122955 Association: NC		4)	Applicant Address: PO BOX 16085 SECTION 7 MADADENI 2951
5)	Existing Licenc ID NO. NOT APF	e Holder: NOT APPLICABLE PLICABLE	6)	Existing Licence Holder Address: NOT APPLICABLE
7)	Type of applicat	tion: NEW OPERATING LICENCE	8)	Operating Licence Number: NOTAVAILABLE
9)	Vehicle Type: O	THER	10)	1 X 15 (SEATED) + 0 (STANDING)
11)	Region: UTHUK	ELA		
12.1	IN KZPRERC2795903 - SCHOLARS AND THEIR PERSONAL EFFECTS: NO.M894 SECTION 7, MADADENI TO QAPHELANI PRIMARY SCHOOL STARTING AT M894 SECTION 7, MADADENI TURN LEFT ON LOCAL STREET DRIVE STRAIGHT TO HOUSE M873 SECTION 7, MADADENI TO PICK UP 1 LEARNER DRIVE STRAIGHT TO HOUSE M864 SECTION 7, MADADENI TO PICK UP 2 LEARNERS DRIVE STRAIGHT AND TURN LEFT TO JOIN MAIN ROAD TO P SECTION 7, MADADENI DRIVE STRAIGHT AND TURN RIGHT TO JOIN MP 16 STREET DRIVE STRAIGHT TO HOUSE P11001 SECTION 7, MADADENI PICK UP 2 LEARNERS DRIVE STRAIGHT AND TURN RIGHT TO JOIN MP 13 STREET DRIVE STRAIGHT TO HOUSE P1100 SECTION 7, MADADENI PICK UP 2 LEARNERS DRIVE STRAIGHT AND TURN RIGHT TO JOIN MP 13 STREET DRIVE STRAIGHT TO HOUSE P1100 SECTION 7, MADADENI PICK UP 2 LEARNERS DRIVE STRAIGHT AND TURN LEFT TO JOIN MP 12 STREET DRIVE STRAIGHT TO HOUSE P1130 SECTION 7, MADADENI PICK UP 1 LEARNERS DRIVE STRAIGHT AND TURN RIGHT TO JOIN MP 18 STREET DRIVE STRAIGHT TO HOUSE P1130 SECTION 7, MADADENI PICK UP 1 LEARNER DRIVE STRAIGHT AND TURN RIGHT TO JOIN MP 18 STREET DRIVE STRAIGHT TO HOUSE P1210 SECTION 7, MADADENI PICK UP 1 LEARNER DRIVE STRAIGHT AND TURN LEFT TO JOIN MP 18 STREET DRIVE STRAIGHT TURN NGAD MPI STREET DRIVE STRAIGHT TO HOUSE P11504 SECTION 7, MADADENI PICK UP 3 LEARNERS DRIVE STRAIGHT AND TURN DRIVE STRAIGHT TURN NGAD MPI STREET DRIVE STRAIGHT AT THE 4-WAY STOP TURN RIGHT TO JOIN KING DINUZULU ROAD DRIVE STRAIGHT AND TURN DRIVE STRAIGHT TURN NGAD MPI STREET DRIVE STRAIGHT AT THE 4-WAY STOP TURN RIGHT TO JOIN MB15 STREET AND STRAIGHT TO SIPHENI SENIOR PRIMARY SCHOOL AND DROP10 LEARNERS AT THE GATE DRIVE STRAIGHT AND TURN RIGHT TO JOIN MB17 STREET DRIVE STRAIGHT TURN RIGHT TO JOIN MD 3 ROAD TO B SECTION 2 MADADENI PICK UP 2 LEARNERS DRIVE STRAIGHT AND TURN RIGHT TO JOIN MD43 STREET DRIVE STRAIGHT TO HOUSE D6104 SECTION 4 MADADENI PICK UP 2 LEARNERS DRIVE STRAIGHT AND TURN RIGHT TO JOIN MD43 STREET DRIVE STRAIGHT TO HOUSE D6104 SECTION 4 MADADENI PICK UP 2 LEARNERS DRIVE STRAIGHT AND TURN RIGHT TO JOIN MD43 STREET DRIVE STRAIGHT TO HOUSE			

	<b>transport</b> Department: Transport Province of KwaZulu-Natal		GAZETTE LGKZNG22-2019-AUG REGION: ALL	
1)	Application Number: APP0115282	2)	Gazette Number: LGKZNG22-2019-AUG	
3)	Applicant: LB MTHETHWA ID NO. 6511115547085 Association: KWANDENGEZI TAXI OWNERS ASSOCIATION	4)	Applicant Address: P.O BOX 13176 KWANDENGEZI KWAZULU NATAL 3607	
5)	Existing Licence Holder: NOT APPLICABLE ID NO. NOT APPLICABLE	6)	Existing Licence Holder Address: NOT APPLICABLE	
7)	Type of application: NEW OPERATING LICENCE	8)	Operating Licence Number: NOTAVAILABLE	
9)	Vehicle Type: MINIBUS	10)	1 X 15 (SEATED) + 0 (STANDING)	
11)	Region: DURBAN WEST			
12.1	Image: 2206RK21004R00048106 - KWANDENGEZI TO DURBAN METRO         FROM KWANDENGEZI TAXI RANK IN TOM-TOM ROAD, RIGHT INTO AND ALONG OLD MAIN ROAD, INTO THE M WHICH BEBOMCES HIGGINSON         HIGHWAY IN AN EASTERLY DIRECTION AND PROCEED INTO GRIMSBY ROAD, INTO SOUTH COAST ROAD, INTO M, INTO UMBILO ROAD, INTO WARWICK         AVENUE, INTO ALICE STREET, LEFT INTO LEOPOLD STREET AND PROCEED TO CANNONGATE TAXI RANK, AND RETURN TO KWANDE-NGEZI TAXI RANK         GENERALLY ALONG THE SAME ROOUTE IN THE OPPOSITE DIRECTION.         2.2 FROM KWANDENGEZI TAXI RANK IN TOM-TOM ROAD, RIGHT INTO AND ALONG OLD RICHMOND ROAD (MF318 WHICH BECOMES MR468), TURN         LEFT INTO M1, PROCEED INTO AND ALONG RICHMOND ROAD TO THE ON-RAMP TO THE N\$, TURN RIGHT ONTO THE N3 AND PROCEED ALONG THE         WESTERN FREEWAY (EAST) INTO OLD DUTCH ROAD, INTO AND ALONG ATE TAXI RANK, AND RETURN TO KWANDE-NGEZI TAXI RANK         INTO RUSSEL STREET, LEFT INTO LEOPOLD STREET AND PROCEED TO CANNONGATE TAXI RANK, AND RETURN TO KWANDE-NGEZI TAXI RANK			
12.2	2206RK2206RK00048105 - KWANDENGEZI TO PINETOWN FROM KWANDENGEZI TAXI RANK IN TOM-TOM ROAD, RIGHT INTO A INTO THE M1, PROCEED INTO AND ALONG RICHMOND ROAD, INTO TURN RIGHT INTO ANDERSON STREET TAXI RANK IN PINETOWN, A KWANDENGEZI TO NEW GERMANY AND RETURN: FROM KWANDEN ROAD, TURN LEFT INTO THE M1, PROCEED INTO AND ALONG RICHI SHEPSTONE ROAD (M32), INTO ESTON ROAD AND PROCEED TO AN GLENUGIE ROAD, OLD MAIN ROAD INTO ANDERSON STREET AND F	WESTMEAD ANE ND RETURN TO GEZI TAXI RANK MOND ROAD, INT IDERSON STREE	D BACK INTO RICHNOND ROAD, INTO AND ALONG O'LD MAIN ROAD, KWANDENGEZI TAXI RANK AND RETURN USING THE SAME ROUTE. IN TOM-TOM ROAD, RIGHT INTO AND ALONG OLD RICHMOND TO AND ALONG OLD MAIN ROAD, INTO CROMPTON STREET, INTO IT TAXI RANK ALONG CROMPTON STREET, LAUTH ROAD,	

		<b>transport</b> Department: Transport Province of KwaZulu-Natal		GAZETTE LGKZNG22-2019-AUG REGION: ALL
1)	Application Nur	nber: APP0115285	2)	Gazette Number: LGKZNG22-2019-AUG
3)	Applicant: R NA ID NO. 86112350 Association: ISI		4)	Applicant Address: FLAT 8D DHUBIR ROAD MEREBANK 4052
5)	Existing Licence ID NO. NOT APF	e <b>Holder:</b> NOT APPLICABLE PLICABLE	6)	Existing Licence Holder Address: NOT APPLICABLE
7)	Type of applicat	ion: NEW OPERATING LICENCE	8)	Operating Licence Number: NOTAVAILABLE
9)	Vehicle Type: M	INIBUS	10)	1 X 15 (SEATED) + 0 (STANDING)
11)	Region: NINGIZ	MU 1		
12.1	2206LS2206LS00053499 - ISIPINGO TO MOBENI ISIPINGO TO MOBENI RANK 32 FROM APPROVED MUNICIPALI RANK A IN ISIPINGO NORTH ONTO OLD MAIN ROAD ISIPINGO, RIGHT ONTO OLD SOUTH COAST ROAD, RIGHT ONTO SOUTH COAST ROAD DIRECT TO APPROVED MUNICIPAL RANK 32? IN MOBENI DROPPING AND PICKING PASSENGERS AND RETURN.ALTERNATIVE ROUTE:1.2. FROM APPROVED MUNICIPAL RANK ?A? IN ISIPINGO NORTH ONTO OLD MAIN ROAD ISIPINGO RIGHT ONTO POROSPECTON ROAD, LEFT ONTO SOUTH COAST ROAD, DIRECT TO APPROVED MUNICIPAL RANK ?2? IN MOBENI DROPPING AND PICKING PASSENGERS AND RETURN.			
12.2				

		<b>transport</b> Department: Transport Province of KwaZulu-Natal		GAZETTE LGKZNG22-2019-AUG REGION: ALL
1)	Application Nun	nber: APP0115287	2)	Gazette Number: LGKZNG22-2019-AUG
3)	Applicant: TG Z ID NO. 77010167 Association: NC	784080	4)	Applicant Address: E2222 OSIZWENI 2952
5)	Existing Licence ID NO. NOT APF	e Holder: NOT APPLICABLE LICABLE	6)	Existing Licence Holder Address: NOT APPLICABLE
7)	Type of applicat	ion: NEW OPERATING LICENCE	8)	Operating Licence Number: NOTAVAILABLE
9)	Vehicle Type: O	THER	10)	1 X 0 (SEATED)
11)	Region: UTHUK	ELA		
12.1	KZPRERC2795952 - SCHOLARS AND THEIR PERSONAL EFFECTS: E2222 OSIZWENI TOWNSHIP TO IZIKO PRIMARY SCHOOL STARTING POINT AT E222 OSIZWENI TOWNSHIP RIGHT DRIVE STRAIGHT TO MAIN ROAD PASS VULINDLELA COMBINE SCHOOL THEN TURN RIGHT TO LOCAL STREET STRAIGHT TO HOUSE E3062 OSIZWENI TOWNSHIP PICK UP ONE (1) LEANER AND DRIVE STRAIGHT THEN TURN RIGHT PASS TWO LOCAL STREET STRAIGHT TO HOUSE E3062 OSIZWENI TOWNSHIP PICK UP ONE (1) LEANER AND DRIVE STRAIGHT THEN TURN RIGHT PASS TWO LOCAL STREET THEN TURN LEFT, DRIVE STRAIGHT TO HOUSE E373 OSIZWENI TOWNSHIP PICK UP TWO (2) LEANERS. CONTINUE DRIVING LOCAL STREET TURN RIGHT THEN DRIVE STRAIGHT TO HOUSE E373 OSIZWENI TOWNSHIP PICK UP TWO (2) LEANERS, THEN TURN LEFT DRIVE PASS MAFIKIZOLO TAVERN TURN RIGHT THEN DRIVE STRAIGHT TO HOUSE NUMBER E004 OSIZWENI TOWNSHIP PICK UP TWO (2) LEANERS. DRIVE STRAIGHT JOIN LOAN HOMES MAIN ROAD DRIVE STRAIGHT AT 3WAY STOP TURN LEFT DRIVE STRAIGHT PASS MAKHANYA PETROL GARAGE CONTINUE STRAIGHT AT ROAD HOUSE SHOP TURN LEFT DRIVE STRAIGHT PASS OSIZWENI STADIUM THEN TURN RIGHT DRIVE STRAIGHT TO IZIKO PRIMARY SCHOOL AT THE GATE DROP ALL7 LEANERS AND BACK HOME. IN THE AFTERNOON USE THE SAME ROUTE IN REVERSE PICK UP 7 LEANERS AT IZIKO PRIMARY SCHOOL GATE AND DROP LEANERS AT THEIR HOMES THEN BACK HOME.			

		transport		GAZETTE
2		Department:		LGKZNG22-2019-AUG
4	ALL	Transport Province of KwaZulu-Natal		REGION: ALL
1)	Application Nur	nber: APP0115289	2)	Gazette Number: LGKZNG22-2019-AUG
3)	Applicant: MS M ID NO. 7406115 Association: Ch		4)	Applicant Address: LOT 3188 EXT 1 CHESTERVILLE KWAZULU NATAL
5)	Existing Licenc ID NO. NOT APP	e Holder: NOT APPLICABLE PLICABLE	6)	4091 Existing Licence Holder Address: NOT APPLICABLE
7)	Type of applica	tion: NEW OPERATING LICENCE	8)	Operating Licence Number: LGKZN1303000148
9)	Vehicle Type: M		10)	1 X 15 (SEATED) + 0 (STANDING)
11) 12.1	Region: DURBA	N CENTRAL		
12.2	<ul> <li>INWARD JOURNEY FROM CHERVILLE EXTENSION 3 TO CHESTERVILLE TOWNSHIP ALONG MAHLATHI ROAD INTO NETLLETON ROAD, INTO WIGGINS ROAD, LEFT INTO BELLAIR ROAD, INTO JAN SMUTS HIGHWAY, TURN LEFT INTO BRICKFIELD ROAD, TURN LEFT INTO BELLAIR ROAD NORTH, PROCEED TO OLD DUTCH ROAD, INTO ALICE STREET (RIGHT INTO MARKET ROAD OR RIGHT INTO A SRVICE ROAD BEHIND ENGLISH MARKET) INTO TOMATO HALL TAXI RANK AND RETURN AS FOLLOWS: FROM TOMATO HALL TAXI RANK INFO WARWIC AVENUE, TURN LEFT INTO CANONGATE ROAD, PROCEED THE WESTERN FREEWAY (NS), WESTBOUND, TURN LEFT INTO BRICKFIELD ROAD OFF-RAMP, TURN LEFT INTO BRICKFIELD, TURN RIGHT INTO JAN SMUTS HIGHWAY, TURN LEFT INTO BELLAIR ROAD, TURN RIGHT INTO WIGGINS ROAD, INTOMAHLATHI ROAD AND PROCEED ALONG MAHLATHI TO CHESTERVILLE TOWNSHIP AND TO CHESERVILLE EXTENSIONS TAXI RANK.</li> <li>2 21004R21004R00047433 - CHESTERVILLE TO DURBAN</li> <li>FROM CHESTERVILLE TOWNSHIP, CHESTERVILLE EXTENSION 1&amp;2 TO DURBAN (TOMATOHALL TAXI RANK).</li> <li>INWARD ROUTE:</li> <li>FROM CHESTERVILLE, CHESTERVILLE EXTENSION 2, TURN INTO INGWENYA ROAD, INTO DENIS SHEPSTONE ROAD, INTO CHESTERVILLE EXTENSION 1, RETURN ALONG DENI SHEPSTONE ROAD, INTO CHESTERVILLE EXTENSION 1, RETURN ALONG DENI SHEPSTONE ROAD, TURN CHESTERVILLE EXTENSION 1, RETURN ALONG DENI SHEPSTONE ROAD, TURN CHESTERVILLE EXTENSION 1, RETURN ALONG DENI SHEPSTONE ROAD, TURN CHESTERVILLE EXTENSION 1, RETURN ALONG DENI SHEPSTONE ROAD, INTO CHESTERVILLE EXTENSION 1, RETURN ALONG DENI SHEPSTONE ROAD, INTO CHESTERVILLE EXTENSION 1, RETURN ALONG DENI SHEPSTONE ROAD, INTO CHESTERVILLE EXTENSION 1, RETURN ALONG DENI SHEPSTONE ROAD, INTO CHESTERVILLE EXTENSION 1, RETURN ALONG DENI SHEPSTONE ROAD, INTO CHESTERVILLE EXTENSION 1, RETURN ALONG DENI SHEPSTONE ROAD, TURN CHESTERT TO SHEAD ADD (LEFT INTO WARWICK AVENUE, RIGHT INTO ALICE STREET, TURN</li></ul>			
	RETURN. FROM WARWIC ROAD, LEFT INT ALONG DENIS S CHESTERVILLE	TO BELLAIR ROAD RIGHT INTO BOOTH ROAD, TURN LEFT INT SHEPSTONE ROAD, INTO NGWENYA ROAD, TURN LEFT INTO	O DENI	ET, TURN RIGHT INTO SYDNEY ROAD, TURN RIGHT INTO FRANCOIS S SHEPSTONE INTO CHESTERVILLE EXTENSION AND RETURN LEADING TO CHESTERVILLE EXTENSION2 AND PROCEED TO
12.3		00047435 - FROM CHESTERVILLE EXTENSION 1, 2 & 3 TO INK	OSI ALB	ERT LUTHULI (CATO MANOR) HOSPITAL
	SHEPSTONE RO	RVILLE EXTENSION 3 INTO CHESTERVILLE TOWNSHIP, INTO	NNIS SH	EPSTONE TURN RIGHT INTO BOOTH ROAD, RIGHT INTO BELLAIR
	BOOTH ROAD, I	I RANK ON BELLAIR ROAD OPPOSITE INKOSI ALBERT LUTHU LEFT INTO DENNIS SHEPSTONE ROAD INTO CHESTERVILLE I	EXTENS	D MANOR) HOSPITAL, RIGHT INTO BELLAIR ROAD, LEFT INTO ION RETURN ALONG DENNIS SHEPSTONE ROAD INTO NGWENYA /ILLE TOWNSHIP THEN INTO CHESTERVILLE EXTENSION 3 TAXI

*		transport						
2		transport Department:		GAZETTE				
2		Transport		LGKZNG22-2019-AUG				
	AND STRATE SAUL	Province of KwaZulu-Natal		REGION: ALL				
1)	Application Nur	mber: APP0115298	2)	Gazette Number: LGKZNG22-2019-AUG				
3)	ID NO. 6211225	IUNDERPERSAD 193082 DRTHERN SUBURBS TAXI ASSOCIATION	4)	Applicant Address: 45 VEERAPPA ROAD NORTHDALE PIETERMARITZBURG KWA-ZULU NATAL 3201				
5)	Existing Licence ID NO. NOT APP	e Holder: NOT APPLICABLE PLICABLE	6)	Existing Licence Holder Address: NOT APPLICABLE				
7)	Type of applicat	tion: NEW OPERATING LICENCE	8)	Operating Licence Number: LKNKZN0152184				
9)	Vehicle Type: M		10)	1 X 15 (SEATED) + 0 (STANDING)				
11)	Region: UMGUN							
12.1								
		BAY/SHAMROCK - IN BOMBAY (KPC0001) TO FREEDO						
	CHURCH.	, GANGEA, HIWALATA, CACTUS, BOMBAT, BALHAMBR	α, NAIDOO, CH	IOTA MOTALA (OLD GREYTOWN), BHAMBATHA (GREYTOWN).				
	OUTBOUND: FR	EEDOM SQUARE TERMINAL NO2 – OFF CHURCH (KP	C0001) TO BON	IBAY/SHAMROCK - IN BOMBAY (KP@0031).				
	FROM OLD MAR BOMBAY.	KET, LANGALIBALELE (LONGMARKET), MURPH, CHU	RCH, BHAMBAT	THA (GREYTOWN), CHOTA MOTALA (OLD GREYTOWN), NAIDOO,				
	ALTERNATIVE R	ROUTING.						
	OUTBOUND.							
	A. CHURCH, GR	EYTOWN, OLD GREYTOWN.						
	RESTRICTIONS.	RESTRICTIONS.						
	ONLY OFF-LOAE OHRTMANN RO. SECONDARY RO ADMIRAL AINTREE ALLANDALE : KH AMRITSAR AUGUSTA BALHOAMBRA : B BELFORT : BOU BERTHA BOMBAY : BALH BOSHOF: CHUR BOUNDARY : BE DEHLI : BOMBAY DRESDA : JUPIT EAST : CHURCH EAST : LONGMA FAILSWORTH FARBREEZE FLAMINGO GANGES : BOUN GHANDHI : BALL GLADIOLA : BEF HEATHER HIMALAYA : CAC JUPITER : DRESS KHAN : ALLAND LARKSPUR : BE LONGMARKET : MANNING : EAST MEDINA : AMRIT MYSORE NAIDOO : KHAN OLD GREYTOWI OLD GREYTOWI OLD GREYTOWI	DING OF PASSENGERS IS PERMITTED ALONG GREYT AD FROM MANNING AVENUE TO ECHO ROAD. OUTES: HAN – OLD GREYTOWN IDALE – NAIDOO SOMBAY – BOMBAY INDARY BELFORT – FAIRBREEZE IAMBRA – BALHAMBRA ICH -LOOP ELFORT FAIRBREEZE Y MYSORE TER – NORTHDALE PRIMARY - LOOP ARKET – CHURCH NDARY – HILALAYA HAMBRA – MYSORE RTHA – LARKSPUR CTUS FAIBREEZE SDA – GHANDI ALE – OLD GREYTOWN RTHA GLADIOLA MURPHY – EAST I ORTHMANN	OWN ROAD FR	YOM MANCHESTER ROAD TO OLD GREYTOWN ROAD AND IN				

1		transport		GAZETTE
Ő		Department:		
2		Transport		REGION: ALL
	SAUR	Province of KwaZulu-Natal		
1)		nber: APP0115299	2)	Gazette Number: LGKZNG22-2019-AUG
3)	ID NO. 6211225	IUNDERPERSAD 193082 DRTHERN SUBURBS TAXI ASSOCIATION	4)	Applicant Address: 45 VEERAPPA ROAD NORTHDALE PIETERMARITZBURG KWA-ZULU NATAL 3201
5)	Existing Licenc ID NO. NOT APF	e Holder: NOT APPLICABLE PLICABLE	6)	Existing Licence Holder Address: NOT APPLICABLE
7)	Type of applica	tion: NEW OPERATING LICENCE	8)	Operating Licence Number: LKNKZN0119328
9)	Vehicle Type: M		10)	1 X 15 (SEATED) + 0 (STANDING)
11)	Region: UMGUN			
12.1	22068T22068T00	0053106 - NORTHDALE N0.4 – OLYMPIA WAY TO FREE	DOM SQUARE	TERMINAL
	INBOUND FROM	1: REGINA/RESERVOIR- NORTHDALE PRIMARY SCHOO	OL ( KPR0017) 1	O FREEDOM SQUARE TERMINAL NO2-OFF CHURCH (KPC0001).
	FROM REGINA,	OLYMPIA, DECCAN, BALHAMBRA, NAIDOO, CHOTA MO	OTALA (OLD G	REYTOWN), BHAMBATHA (GREYTOWN), CHURCH.
	OUTBOUND FRO (KPR00017)	DM: FREEDOM SQUARE TERMINAL NO2 -OFF CHURC	H (KPC0001) T	O REGINA/RESERVOIR – NORTHDALE PRIMARY SCHOOL
	FROM OLD MARKET, LANGALIBALELE (LONGMARKET), MURPHY, CHURCH, BHAMBATHA (GREYTOWN), CHOTA MOTALA (OLD GREYTOWN), NAIDOO BALHAMBRA, DECCAN, OLYMPIA, REGINA, RESERVOIR, RETURN REGINA.			
	ALTERNATIVE F	ROUTING		
	OUTBOUND A CHURCH, NEV	N GREYTOWN, OLD GREYTOWN.		
OUTBOUND A CHURCH, NEW GREYTOWN, OLD GREYTOWN. RESTRICTIONS ONLY OFF-LOADING OF PASSENGERS PERMITTED ALONG GREYTOWN ROAD FROM MANCHESTER ROAD TO OLD GREYTOWN ROAD, AN OHRTMAN ROAD FROM MANNING AVENUE TO ECHO ROAD. ALONG THIS SECTION OF THE ROUTE, THE LOADING OF PASSENGERS IS NO PERMITTED. SECONDARY ROUTES: ALLANDALE - NAIDOO BOSHOP: CHURCH LOOP CORA : DECCAN _LORNELIA DAPHINE DECCAN : JUDITH – OLYMPIA DRESDA : MARION OLYMPIA EAST : LONGMARKET _ CHURCH FAILSWORTH H HAN : LONGMARKET _ CHURCH H HAN : LONGMARKET _ CHURCH OLD GREYTOWN: MANCHESTER – NEW GREYTOWN MANING: EAST ORTHMANN LONGMARKET : MURPHY – EAST LORNELIA MANING: EAST ORTHMANN MARION MERINA MINERVA MYSORE : OLD GREYTOWN MERINA OLD GREYTOWN : MANCHESTER – NEW GREYTOWN MERINA MINERVA MYSORE : OLD GREYTOWN MERINA OLD GREYTOWN : MANCHESTER – NEW GREYTOWN MERINA MINERVA MINE				

	<b>transport</b> Department: Transport Province of KwaZulu-Natal		GAZETTE LGKZNG22-2019-AUG REGION: ALL
1)	Application Number: APP0115304	2)	Gazette Number: LGKZNG22-2019-AUG
3)	Applicant: N SHANGE ID NO. 6506125444083 Association: KWANDENGEZI TAXI OWNERS ASSOCIATION	4)	Applicant Address: 136 YASMIN MARIANHILL 3610
5)	Existing Licence Holder: NOT APPLICABLE ID NO. NOT APPLICABLE	6)	Existing Licence Holder Address: NOT APPLICABLE
7)	Type of application: NEW OPERATING LICENCE	8)	Operating Licence Number: NOTAVAILABLE
9)	Vehicle Type: MINIBUS	10)	1 X 15 (SEATED) + 0 (STANDING)
11)	Region: DURBAN WEST		
12.1	AVENUE, INTO ALICE STREET, LEFT INTO LEOPOLD STREET AND F GENERALLY ALONG THE SAME ROOUTE IN THE OPPOSITE DIREC 2.2 FROM KWANDENGEZI TAXI RANK IN TOM-TOM ROAD, RIGHT IN LEFT INTO M1, PROCEED INTO AND ALONG RICHMOND ROAD TO T WESTERN FREEWAY (EAST) INTO OLD DUTCH ROAD, INTO ALICE INTO RUSSEL STREET, LEFT INTO LEOPOLD STREET AND PROCEI GENERALLY ALONG THE SAME ROUTE IN THE OPPOSITE DIRECT	SBY ROAD, INTO PROCEED TO CAI TION. ITO AND ALONG ' ITE ON-RAMP TO STREET, INTO SC ED TO CANNONG.	SOUTH COAST ROAD, INTO NT, INTO UMBILO ROAD, INTO WARWICK NNONGATE TAXI RANK, AND RETURN TO KWANDE-NGEZI TAXI RANH OLD RICHMOND ROAD (MIR018 WHICH BECOMES MR468), TURN THE N8, TURN RIGHT ONTO THE N3 AND PROCEED ALONG THE LIDIERS' WAY, RIGHT INTO QUEEN STREET, INTO PINE STREET,
12.2		) WESTMEAD ANI AND RETURN TO NGEZI TAXI RANK IMOND ROAD, IN NDERSON STREE	D BACK INTO RICHMOND ROAD, INTO AND ALONG O'LD MAIN ROAD, KWANDENGEZI TAXI RANK AND RETURN USING THE SAME ROUTE. IN TOM-TOM ROAD, RIGHT INTO AND ALONG OLD RICHMOND TO AND ALONG OLD MAIN ROAD, INTO CROMPTON STREET, INTO ET TAXI RANK ALONG CROMPTON STREET, LAUTH ROAD,

	transport Department: Transport Province of KwaZulu-Natal		GAZETTE LGKZNG22-2019-AUG REGION: ALL
1)	Application Number: APP0115306	2)	Gazette Number: LGKZNG22-2019-AUG
3)	Applicant: N SHANGE ID NO. 6506125444083 Association: KWANDENGEZI TAXI OWNERS ASSOCIATION	4)	Applicant Address: PO BOX 35023 MARIANHILL 4010
5)	Existing Licence Holder: NOT APPLICABLE ID NO. NOT APPLICABLE	6)	Existing Licence Holder Address: NOT APPLICABLE
7)	Type of application: NEW OPERATING LICENCE	8)	Operating Licence Number: NOTAVAILABLE
9)	Vehicle Type: MINIBUS	10)	1 X 15 (SEATED) + 0 (STANDING)
11)	Region: DURBAN WEST		
12.1	2206RK21004R00048106 - KWANDENGEZI TO DURBAN METRO FROM KWANDENGEZI TAXI RANK IN TOM-TOM ROAD, RIGHT INTO A HIGHWAY IN AN EASTERLY DIRECTION AND PROCEED INTO GRIMS AVENUE, INTO ALICE STREET, LEFT INTO LEOPOLD STREET AND P GENERALLY ALONG THE SAME ROOUTE IN THE OPPOSITE DIRECT	BY ROAD, INTO	SOUTH COAST ROAD, INTO MT, INTO UMBILO ROAD, INTO WARWICK
12.2	2.2 FROM KWANDENGEZI TAXI RANK IN TOM-TOM ROAD, RIGHT INT LEFT INTO M1, PROCEED INTO AND ALONG RICHMOND ROAD TO TI WESTERN FREEWAY (EAST) INTO OLD DUTCH ROAD, INTO ALICE S INTO RUSSEL STREET, LEFT INTO LEOPOLD STREET AND PROCEE GENERALLY ALONG THE SAME ROUTE IN THE OPPOSITE DIRECTIC 2206RK2206RK00048105 - KWANDENGEZI TO PINETOWN	ION. 'O AND ALONG HE ON-RAMP TO TREET, INTO SO D TO CANNONG	OLD RICHMOND ROAD (MI618 WHICH BECOMES MR468), TURN THE N8, TURN RIGHT ONTO THE N3 AND PROCEED ALONG THE ILDIERS' WAY, RIGHT INTO QUEEN STREET, INTO PINE STREET,

		<b>transport</b> Department: Transport Province of KwaZulu-Natal		GAZETTE LGKZNG22-2019-AUG REGION: ALL
1)	Application Nun	nber: APP0115314	2)	Gazette Number: LGKZNG22-2019-AUG
3)	Applicant: JB At ID NO. 79062651 Association: NC	178088	4)	Applicant Address: 43 B OLGLE RD AUSTERVILLE, DURBAN KWA ZULU NATAL 4052
5)	Existing Licence ID NO. NOT APP	e Holder: NOT APPLICABLE PLICABLE	6)	Existing Licence Holder Address: NOT APPLICABLE
7)	Type of applicat	ion: NEW OPERATING LICENCE	8)	Operating Licence Number: LGKZN1304000002
9)	Vehicle Type: M	OTORCAR	10)	1 X 4 (SEATED) + 0 (STANDING)
11)	Region: DURBA	N CENTRAL		
12.1	KZNMT10007900	- FROM 43B OGLE ROAD AUSTERVILLE, TO POIN	ITS WITHIN A RADI	US OF 50 (FIFTY) KILOMETERS THEREFROM AND RETURN.

1		transport		CAZETTE
2		Department:		
		Transport		LGKZNG22-2019-AUG
	ALSISTIKUTE SALVE	Province of KwaZulu-Natal		REGION: ALL
1)	Application Nur	nber: APP0115323	2)	Gazette Number: LGKZNG22-2019-AUG
3)	Applicant: MJ R ID NO. 4805315 Association: YE		4)	Applicant Address: 41 STREET 224 LOT 1320- SECTION B UMLAZI 4066
5)	Existing Licenc ID NO. NOT APP	e Holder: NOT APPLICABLE PLICABLE	6)	Existing Licence Holder Address: NOT APPLICABLE
7)	Type of applica	tion: NEW OPERATING LICENCE	8)	Operating Licence Number: LGKZN1303000197
9)	Vehicle Type: M		10)	1 X 15 (SEATED) + 0 (STANDING)
11)	Region: DURBA			
	<ul> <li>11. 2202J52206LS00053702 - YELLOWWOOD PARK TO DURBAN</li> <li>1. FORWARD JOURNEY: YELLOWWOOD PARK TO DURBAN</li> <li>1.1. FROM PELICAN PLACE YELLOWWOOD PARK, TURN LEFT INTO CURLI HOWDEN ROAD, RIGHT INTO TERNWAY AVENUE, INTO LINNET ROAD, RIG VERITY AVENUE, INTO LANGTON ROAD, RIGHT INTO WINGATE ROAD, RIG NOAD, LEFT INTO SOUTH COAST ROAD, LEFT INTO EDWIN SWALES DRIVI INTO WARWICK AVENUE, RIGHT INTO ALICE STREET AND PROCEED TO TI 1.2. ALONG THE SAME ROUTE AS ABOVE, INTO ALICE STREET, RIGHT INTO ROAD, RIGHT INTO PINE STREET, AND PROCEED TO THE TAXI STOP, ALO AND PROCEED TO THE TAXI RANK ON ALICE STREET AND RETURN AS PE 1.3. ALONG THE SAME ROUTE AS ABOVE, INTO KENYON HOWDEN ROAD, HALIFAX ROAD, LEFT INTO LEICESTER ROAD, INTO WABILO ROAD, RIGHT IN STREET AND PROCEED TO THE TAXI RANK ON ALICE STREET AND RETUR STREET AND PROCEED TO THE TAXI RANK ON ALICE STREET AND RETUR 1.3.1. ALONG THE SAME ROUTE AS IN (1.3)ABOVE, INTO BERA ROAD, RIGHT WAY, LEFT INTO COMMERCIAL ROAD, RIGHT INTO WALNUT ROAD, RIGHT NUSSELL STREET, RIGHT INTO ALICE STREET, AND PROCEED TO THE TAXI 1.3.2. ALONG ANY OF ROUTES1.2 TO 1.3 ABOVE, INTO BERA ROAD, INTO PINE STREET TAXI STOP, ALONG PINE STREET, RIGHT INTO RUSSELL STF STREET.</li> <li>1.3.3. ALONG ANY OF THE ROUTE S1.1 TO 1.3 ABOVE, INTO BLAMEY ROAD, LEFT INTO ALIWAL STREET, LEFT INTO PINE STREET, INTO BLAMEY ROAD, CFF- RAMP INTO MOORE ROAD, RIGHT INTO WARWICK AVENUE, RIGHT IN 3.0. RETURN JOURNEY: DURBAN TO YELLOWWOOD PARK</li> <li>3.1. FROM ALICE STREET TAXI STOP, ALONG ANY OF THE FORWARD ROUTI 3.2. FROM ALICE STREET TAXI STOP, ALONG PINE STREET, RIGHT IN 3.0. RETURN JOURNEY: DURBAN TO YELLOWWOOD PARK</li> <li>3.1. FROM ALICE STREET TAXI STOP, ALONG PINE STREET, LEFT INTO ROAD, INTO SARNIA /UMBILO ROAD, INTO EDWIN SWALES DRIVE PROCEED TO YELLOWWOOD PARK ALONG ANY OF THE FORWARD ROUTI 3.2. FROM ALICE STREET TAXI STOP</li></ul>		IT INTO I TINTO I OWOOD C, INTO S IE TAXI F O SOLDIE IG PINE R ROUTE R ROUTE R ROUTE R ROUTE TO BERE TO BERE TO BERE TO BERE TO NAS PEE TO NAS PEE INTO INI CAXI STO ROAD IN TO ALICE RIGHT I E IN REVE TO COM SARDINE TO SOU OAD STE	KENYON HOWDEN ROAD, LEFT INTO BALE AVENUE, RIGHT INTO ROAD, INTO ROLAND CHAPMAN DRIVE, RIGHT INTO BLAMEY ARINA ROAD, INTO UMBILO ROAD, RIGHT INTO BERA ROAD, LEFT RANK ON ALICE STREET AND RETURN AS PER ROUTB. "RS WAY, LEFT INTO COMMERCIAL ROAD, RIGHT INTO WALNUT STREET, RIGHT INTO RUSSELL STREET, RIGHT INTO ALICE STREET 3. ITO RADCLIFF, RIGHT INTO GLANNVILLE ROAD, RIGHT INTO HT INTO BLAMEY ROAD, LEFT INTO SOUTH COAST ROAD, INTO 54 ROAD, LEFT INTO WARWICK AVENUE, RIGHT INTO ALICE 8 ROUTE3. VARWICK AVENUE, RIGHT INTO ALICE STREET, INTO SOLDIERS 6 STREET, INTO TAXI STOP, ALONG PINE STREET, RIGHT INTO 54 ROAD, LEFT INTO ALIVAL STREET, LEFT INTO SOLDIERS 6 STREET. REET, LEFT INTO ALIWAL STREET, LEFT INTO PINE STREET, INTO 54 ROAD ALICE STREET AND PROCEED TO THE TAXI RANK IN ALICE COSI ALBERT LUTHULI FREEWAY (M), RIGHT INTO WEST STREET, P, ALONG PINE STREET, RIGHT INTO ALICE STREET AND PROCEED TO INKOSI ALBERT LUTHUIL FREEWAY (M), NOORE ROAD 5 STREET AND PROCEED TO ALICE STREET AND PROCEED TO INKOSI ALBERT LUTHUIL FREEWAY (M), NOORE ROAD 5 STREET AND PROCEED TO ALICE STREET AND PROCEED TO INKOSI ALBERT LUTHUIL FREEWAY (M), NO MOORE ROAD 5 STREET, LEFT INTO MARKET STREET, INTO WILLAMS ROAD/ NTO SOUTH COAST ROAD, RIGHT INTO BALMEY ROAD AND 5 RSE. MERCIAL ROAD, RIGHT INTO WALNUT ROAD, RIGHT INTO PINE 5 RSEET, RIGHT INTO WALNUT ROAD, RIGHT INTO PINE 5 RSEET, RIGHT INTO WALNUT ROAD, RIGHT INTO PINE 5 RSEET, RIGHT INTO WALNUT ROAD, RIGHT INTO PINE 5 RSTREET, RIGHT INTO SMITH STREET, INTO WILLIAMS/SYDNEY
12.2		0053703 - YELLOWWOOD PARK TO CLAIRWOOD PARK TO CLAIRWOOD (TRENT ROAD) TAXI RANK		
	RADCLIFF ROAD	D, RIGHT INTO GLANVILLE ROAD, LEFT INTO ALAMEIN AVEN	UE, RIG	SHER ROAD, RIGHT INTO KENYON HOWDEN ROAD, RIGHT INTO HT INTO NORWICH CRESCENT, RIGHT INTO ATHERSTONE PLACE, ST ROAD, LEFT INTO TRENT ROAD AND PROCEED TO THE TAXI
	RETURN JOURN	IEY : CLAIRWOOD (TRENT ROAD) TO YELLOWWOOD PARK.		
	FROM TRENT R ALONG ANY OF	OAD TAXI RANK, RIGHT INTO SOUTH COAST ROAD, RIGHT THE FORWARD ROUTES IN REVERSE.	INTO BLA	AMEY ROAD, AND PROCEED TO YELLOWWOOD PARK TAXI RANK

	De Tra	ransport epartment: ansport ovince of KwaZulu-Natal		GAZETTE LGKZNG22-2019-AUG REGION: ALL
1)	Application Number	: APP0115337	2)	Gazette Number: LGKZNG22-2019-AUG
3)	Applicant: DD CELE ID NO. 83031352810 Association: ENGO		4)	Applicant Address: C1034 UMLAZI NATHI NDLOVU LANE
5)	Existing Licence Ho ID NO. NOT APPLIC/	Ider: NOT APPLICABLE ABLE	6)	4031 Existing Licence Holder Address: NOT APPLICABLE
7)	Type of application:	NEW OPERATING LICENCE	8)	Operating Licence Number: LGKZN1103000124
9)	Vehicle Type: MINIB	US	10)	1 X 15 (SEATED) + 0 (STANDING)
11)	Region: NINGIZMU 1			
12.1	FROM AN APPROVED ALONG THE WAY),LE ALEXANDER AVENUE	ET INTO P725 INTO MANGOSUTHU HIGHWAY, RIGHT I E, INTO ALEXANDER AVENUE TAXI RANK, ISIPINGO AI	NTO PRIN	D17, LEFT INTO D1011, INTO INWABE ROAD (PICK UP AND DROP ICE MCAIZENI DRIVE, RIGHT INTO OLD MAIN ROAD, RIGHT INTO IN INTO AND ALONG ALEXANDER AVENUE, INTO THOMAS AVENUE YAMENI ALONG THE REMAINDER OF THE FORWARD ROUTE IN

		transport Department:		GAZETTE LGKZNG22-2019-AUG
Ę		Transport <b>Province of KwaZulu-Natal</b>		REGION: ALL
1)	Application Nun	nber: APP0115347	2)	Gazette Number: LGKZNG22-2019-AUG
3)	Applicant: TS M ID NO. 58030654 Association: NC		4)	Applicant Address: P.O BOX 436 NQUTHU 3135
5)	Existing Licence ID NO. NOT APP	e Holder: NOT APPLICABLE PLICABLE	6)	Existing Licence Holder Address: NOT APPLICABLE
7)	Type of applicat	tion: INCREASE IN CARRYING CAPACITY AND COV	8)	Operating Licence Number: LGKZN0203000313
9)	Vehicle Type: M		10)	1 X 22 (SEATED) + 0 (STANDING)
11)	Region: UMZIN	/ATHI		
12.1	<ul> <li>1207GY207GY00050419 - CONDITIONS/RESTRICTIONS</li> <li>1. PASSENGERS MAY BE PICKED UP AND / OR SET DOWN ONLY DESIGNATED TAXI RANKS OR TAXI STOPS, WHICH SHALL EXCLUDE BUS STOPS.</li> <li>2. ON THE INBOUND TRIP TO DURBAN, PIETERMARITZBURG, EMPANGENI, NEWCASTLE, VRYHEID, DUNDEE, LADYSMITH, AND JOHANNESBURG NO PASSENGERS MAY BE PICKED UP ON ROUTE FROM LEAVING THE MAGISTERIAL OF NQUTHU UNTIL REACHING THE DESTINATION RANK.</li> <li>3. ON THE RETURN TRIP TO NQUTHU, NO PASSENGERS MAY BE SET DOWN UNTIL REACHING THE MAGISTERIAL DISTRICT OF NOUTHU.</li> <li>4. ENTRY OR RANKING ON PRIVATE PROPERTY IS NOT PERMITTED WITHOUT THE WRITTENPERMISSION OF THE LANDLORD, A COPY OF WHICH ML BE SUPPLIED TO THE BOARD BEFORE UPLIFITING THE OPERATING LICENCE</li> <li>5. WITHOUT HAVING ENTERED INTO AN AGREEMENT WITH THE OTHER OPERATORS ON A COMMON ROUTE, AS CONTEMPLATED BY SECTIONS8 (2) IOF ACT 22 OF 2000, PICKING UP OR SETTING DOWN OF PASSENGERS ON SUCH ROUTE IS NOT PERMITTED. A COPY OF SUCH AGREEMENT MUST B SUPPLIED TO THE BOARD.</li> <li>6. AT RANKS, WHETHER ON-STREET OR OFF-STREET, ONLY THE TAXIS THAT CAN BE ACCOMMODATED IN THE DEMARCATED AREA MAY OCCUPY 'RANK, EXCESS VEHICLES MUST HOLD ELSEWHERE AT DESIGNATED HOLDING ARREARS.</li> <li>7. RANK PERMITS OR LETTERS OF AUTHORITY MUST BE PRODUCED WHEN UPLIFTING, IN RESPECT OF ALL RANKS IN MUNICIPAL ARREARS, IN PARTICULAR MAJOR TOWNS AND CITIES AND IN PARTICULAR IN RESPECT OF INTER-PROVINCIAL DESTINATIONS.</li> <li>8. THE VEHICLE MUST BE COVERED BY MOTOR VEHICLE INSURANCE AS WELL AS PERSONAL LIABILITY INSURANCE.</li> <li>9. THE VALICE MUST BE COVERED BY MOTOR VEHICLE INSURANCE AS WELL AS PERSONAL LIABILITY INSURANCE.</li> <li>9. THE ALLOCATION OF ANY ROUTE OR PORTION OF HE ROUTE IS SUBJECT TO THE CONDITION THAT HAS BEEN APPROVED AND ALLOCATED IN GOOD FAITH AND SUCH ROUTE WILL BE INVALID SHOULD IT TRANSPIRE THAT THE ROUTE OR PORTION THEREOF WILL, OR HAS CAUSED CONFLIC DUE TO ITH AVING BEEN APPROVED BASED ON INCORRECT OR FALSE INFORMATION SU</li></ul>			
12.2	2207GY2207GY0 PASSENGERS E	)0050420 - FROM NQUTHU TAXI RANK TO POINT WITHIN THE :N ROUTE.	PROVIN	ICE OF KZN ONLY. NO PICKING UP OR SETTING DOWN OF
12.3	2207GY2206KU10047656 - NQUTU TO DURBAN FROM NQUTHU TAXI RANK INTO AND ALONG R68 TO BABANANGO, RIGHT INTO R34, PASSING THROUGH MELMOTH, RIGHT INTO R66 PASSING THROUGH ESHOWE, PROCEED ALONG R66, RIGHT INTO R102 TO NGINGINDLOVU AND PROCEED TO STANGER ALONG R02, PASSING THROUGH STANGER AND TO N2, RIGHT INTO R1020/N2 AND PROCEED DIRECT TO DURBAN INTO R102 INTO UMNGENI ROAD (R102) SETTING DOWN AT DURBAN STATION AND PROCEED ALONG UMNGENI ROAD INTO SOLDIERS WAY, RIGHT INTO LEOPOLD STREET, LEFT INTO MARKET STREET, RIGHT INTO SMITH STREET, RIGHT INTO WARWICK AVENUE, INTO UNIVERSITY AVENUE TAXI RANK AND RETURN ALONG WARWICK AVENUE, RIGHT INTO ALICE STREET, LEFT INTO ALBERT STREET. RIGHT INTO UMNGENI ROAD AND RETURN TO NQUTHU ALONG THE FORWARD ROUTE IN REVERSE.			ND PROCEED TO STANGER ALONG RI02,PASSING THROUGH O RI02 INTO UMNGENI ROAD (RI02) SETTING DOWN AT DURBAN D LEOPOLD STREET, LEFT INTO MARKET STREET,RIGHT INTO SMITH D RETURN ALONG WARWICK AVENUE, RIGHT INTO ALICE STREET,
12.4	FROM NQUTHU	TO ALLEN STREET AT THE LAST ROBOT TURN LEFT AND RIC	DD RIVE	R,INTO R34(P41),INTO R37,LEFT INTO N11 AND PROCEED TO NEWCASTLE TAXI RANK RETURN TO NQUTHU ALONG THE
12.5	FROM NQUTHU	0047669 - NQUTHU TO EMONDLO TO EMONDLO TAXI RANK ALONG P54,TURN OFF AT MASONI TURN ALONG THE FORWARD ROUTE IN REVERSE.	DO CRO	SSING WHICH BECOMES R9 PICKING UP AND DROPPING OFF EN
12.6	2207GY2207J510	0047671 - NQUTHU TO VRYHEID		
	FROM NQUTHU INTO AND ALONG P54, TURN OFF AT MASONDO CROSSING WHICH BECOMES R9, PROCEED ALONG MONDLO/GOBINSIMBI WHICH BECOMES R14 AND PROCEED TO JUNCTION OF VRYHEID AND MELMOTH ROADS WHICH BECOMES R43 AND PROCEED TO UTRECHT STREET IN VRYHEID.AT THE FIRST ROBOT, TURN RIGHT AND SHORT LEFT VRYHEID TAXI RANK AND RETURN ALONG THE FORWARD ROUTE IN REVERSE.		HICH BECOMES R43 AND PROCEED TO UTRECHT STREET IN	
12.7	2207GY2207EP1	0047677 - NQUTHU TO NKANDLA		
		TAXI RANK INTO AND ALONG R68 TO FORT LOUIS,INTO AND TE IN REVERSE.	ALONG	P50-3 STRAIGHT TO NKANDLA TAXI RANK AND RETURN ALONG THE
12.8	FROM NQUTHU	)0047657 - NQUTU TO EMPANGENI TAXI RANK ALONG THE SAME ROUTE AS IN3ABOVE,UP TO I I ROAD AND PROCEED DIRECT TO EMPANGENI TAXI RANK A		NI ALONG R66 AT KWALINI TURN LEFT INTO AND ALONG R34,WHICH URN THE FORWARD ROUTE IN REVERSE.

		<b>transport</b> Department: Transport Province of KwaZulu-Natal		GAZETTE LGKZNG22-2019-AUG REGION: ALL	
1)	Application Nur	nber: APP0115348	2)	Gazette Number: LGKZNG22-2019-AUG	
3)	Applicant: EN K ID NO. 76030362 Association: MA		4)	Applicant Address: P.O. BOX 3513 MANDENI KWA- ZULU NATAL	
5)	Existing Licenc ID NO. NOT APF	e Holder: NOT APPLICABLE PLICABLE	6)	4491 Existing Licence Holder Address: NOT APPLICABLE	
7)	Type of applicat	tion: NEW OPERATING LICENCE	8)	Operating Licence Number: LKNKZN0146010	
9)	Vehicle Type: M	INIBUS TAXI	10)	1 X 9-16 (SEATED) + 0 (STANDING)	
11)	Region: ILEMBE	E			
12.1	FROM MANDINI STREET TURN F	RIGHT INTO VICTORIA STREET AND THEN TURN LEFT IN H TAXI RANK TURN RIGHT INTO VICTORIA STREET AND L	ROUTE2 AB( TO MELMOT LEFT INTO P		
12.2		D THE STARTING POINT USING THE SAME FORWARD RO 0047489 - MANDINI TAXI RANK TO ULUNDI TAXI RANK	UTE.		
12.2	FROM MANDINI KING DINIZULU	TAXI RANK USE THE OUTWARD ROUTES AS STATED IN I HIGHWAY IN ULUNDI TURN RIGHT INTO PRINCESS MAGO		OVE THEN ALONG R66/ R34 BECOMING R66 WHICH CHANGES INTO T THEN LEFT INTO ULUNDI TAXI RANK.	
			ET THEN LE	FT INTO KING DINIZULU HIGHWAY BECOMING R66 THEN DRIVE	
12.3	2206WA22071T1	0047514 - MANDINI TO ESHOWE			
	ALSO CHANGES PROCEED ALON OSBORNE ROAI ALTERNATIVE R FROM MANDINI	TAXI RANK TURN RIGHT INTO ROAD NO.459 TURN LEFT I	T AND JOIN N ROSS HIG NK. INTO ROAD	R102.TURN LEFT AND SHWAY THEN RIGHT INTO NO. 258 PROCEED	
	STRAIGHT AND TURN LEFT INTO R102 THEN DRIVE ALONG AS STATED ABOVE TO THE FINAL DESTINATION. ALTERNATIVELY: DRIVE ALONG ROAD NO.258 AND TURN LEFT INTO N2 FREE WAY THEN LEFT INTO R66 ESHOWE DIRECTION AND PROCEED ALONG R66 THEN LEFT TURN INTO KANGELA ROAD AND LEFT TURN IN TO MANGOSUTHU BUTHELEZI DRIVE AND LEFT INTO OSBORNE ROAD THEN RIGHT INTO A ROAD WHICH LEADS TO ESHOWE TAXI RANK.				
	BACKWARDS US	TAXI RANK TURN LEFT INTO MAIN ROAD THEN RIGHT IN SING THE SAME FORWARD ROUTE OR FROM JOHN ROS	S HIGHWAY	OSS HIGHWAY BECOMING ROAD NO.1323 AND THEN DRIVE PROCEED INTO OSBORNE ROAD, THEN RIGHT INTO TO 1766 AND DRIVE BACKWARDS USING THE SAME FORWARD	
12.4	FROM MANDINI	00047515 - UNIVERSITY PARK TO REKENS/ISITHEBE, SUN TAXI RANK DRIVE ALONG AS DETAILED IN ROUTE2 ABO DRIVE ALONG ALL THE MAIN STREETS SUCH AS YELLOW	VE THEN AT	ISITHEBE TURN LEFT INTO BLUE STREET THEN GO ALONG GREEN	
	RETURN ROUTE FROM AGREED SAME FORWAR	UPON PICK-UP POINTS IN ISITHEBE INDUSTRIAL AREA D	RIVE ALON	G ALL MAIN STREETS BACK TO THE STARTING POINT USING THE	
12.5	FROM MANDINI ALONG N2 FREE	E WAY. DRIVE ALONG № AND AFTER PASSING KWAMSAN O RIVERVIEW ROAD AND THEN RIGHT INTO INYATHI ROA	ROUTE 2 A	BOVE THEN ALONG ROAD NO. 258 TURN LEFT AND PROCEED IP TURN RIGHT INTO ROAD NO. 1237/ R618 PROCEED ALONG THEN GAIN INTO INKOSI MTUBATUBA ROAD THEN PROCEED STRAIGHT	
	RETURN ROUTE FROM MTUBATU THE SAME FOR	JBA TAXI RANK DRIVE ALONG INKOSI MTUBATUBA ROAD	THE TURN	LEFT INTO INYATHI ROAD AND THEN DRIVE BACKWARDS USING	
12.6	2206WA2206W9	00047517 - MANDINI TAXI RANK TO NONGOMA			
	BECOMING KING	TAXI RANK USE THE OUTWARDS ROUTES AS STATED IN 3 DINIZULU HIGHWAY IN ULUNDI WHICH CHANGES BACK DMA STILL ALONG THE SAME ROUTE TURN LEFT INTO N	TO R66 AF	TER PASSING ULUNDI,	
	REVERSE ROUT	ſĒ.			
	FROM NONGOMA TAXI RANK TURN RIGHT INTO R66 THEN PROCEED STRAIGHT TO THE STARTING POINT USING THE SAME FORWARD ROUTE.				

## **CONTINUES ON PAGE 130 - PART 2**

This gazette is also available free online at www.gpwonline.co.za



KwaZulu-Natal Province KwaZulu-Natal Provinsie

ISIFUNDAZWE SAKWAZULU-NATALI

## Provincial Gazette • Provinsiale Koerant • Igazethi Yesifundazwe


(Registered at the post office as a newspaper) • (As 'n nuusblad by die poskantoor geregistreer) (Irejistiwee njengephephandaba eposihhovisi)

## PIETERMARITZBURG

Vol. 13

19 SEPTEMBER 2019 19 SEPTEMBER 2019 19 KUMANDULO 2019 No. 2120

PART2 OF 2



		<b>transport</b> Department: Transport <b>Province of KwaZulu-Natal</b>		GAZETTE LGKZNG22-2019-AUG REGION: ALL
12.7	FROM MANDINI NO.P459 BECOM BECOMES GRAI INTO A DRIVE-W REVERSE ROUT FROM EMPANG	/IING WHITE STREET AT ISITHEBE AND PROC VTHAM HIGHWAY THEN TURN RIGHT TOWAF /AY WHICH LEADS TO EMPANGENI TAXI RAN 'E. ENI TAXI RANK JOIN TANNER ROAD THEN TU	EED ALONG AS DETAILED ABOVE IN RC IDS FOURTH AVENUE CIRCLE THEN LEF K A AND FINALLY LEFT INTO A LONG DIS IRN LEFT AND DRIVE INTO FOURTH AVE	T AND DRIVE ALONG TANNER ROAD THEN RIGHT
12.8	2206WA2207XJ1 FROM MANDINI	D ROUTE TO DRIVE BACK TO THE STARTING 0047520 - MANDINI TAXI RANK TO EMPANGE TAXI RANK TO EMPANGENI TAXI RANK, TURI NGENI TAXI RANK DROP OFF AND PICK UP A	NI TAXI RANK N RIGHT FROM MANDINI ROBOT, TURN I	LEFT INTO R02 (N2), TURN RIGHT USING TANNER THE SAME ROUTE
12.9	2206WA1205GJ10047523 - MANDINI TO STANGER FROM MANDINI TAXI RANK MAKE USE OF OUTWARD ROUTES AS DETAILED IN ROUTE1 ABOVE THEN AT AN INTERSECTION OF RI02 AND BLYTHEDALE BEACH IN STANGER TURN RIGHT INTO LINK STREET AND RIGHT AGAIN JOINING BALCOMB STREET THEN LEFT INTO STANGER TAXI RANK. RETURN USING THE SAME ROUTE			
12.10	FROM MANDINI	0047527 - MANDINI TAXI RANK TO MKUZE TA TAXI RANK MAKE USE OF OUTWARDS ROUT OVE AND ARRIVE AT MKUZE TAXI RANK.		E, THEN ALONG R102 PROCEED ALONG AS STATED
12.11	FROM MANDINI TURN LEFT INTO BLYTHEDALE BI LEFT INTO M4, 1 ROAD. PROCEE SMITH STREET	D ROAD NO.258 THEN PROCEED ONTO AN O EACH DRIVE ALONG R74 AND THEN JOIN INT 'HEN PROCEED TOWARDS THE CITY CENTR D ALONG AND TURN RIGHT INTO LEOPOLD S	ROAD FROM THE RANK THEN TURN RIG N RAMP TO RIO2, TURN LEFT SOUTHWA O N2 FREEWAY. PROCEED ALONG N2 FR E ALONG M4 AND TURN RIGHT INTO M17 STREET THEN LEFT MARKET ROAD AND	SHT INTO ROAD NO. 1459, DRIVE ALONG THEN RDS ALONG R102.AT STANGER TURN LEFT INTO EEWAY AND TURN LEFT AT UMHLANGA INTO M1 W ARGYLE ROAD THEN LEFT INTO R102 UMGENI THEN JOIN WILLIAMS ROAD. TURN RIGHT INTO NTO ALBERT STREET AND PARK ON THE RIGHT
	CLOETE JUNCT PROCEED ALON	TAXI RANK PROCEED AS STATED ABOVE IN ION TURN LEFT INTO N3 TOWARDS EAST TH	EN JOIN OLD DUTCH ROAD BECOMING A STATION THEN PROCEED ALONG WILLIA	GHT INTO N2 FREEWAY DRIVE ALONG AND AT E.B. ALICE STREET THEN RIGHT INTO MARKET ROAD AMS ROAD AND TURN RIGHT INTO SMIT STREET
	PROCEED STRA	R'S CENTRE TAXI RANK EITHER RIGHT INTO	ARDS USING THE SAME FORWARD ROL	OLD STREET AND JOIN CANONGATE ROAD THEN JTE AS STATED ABOVE OR DRIVE ALONG UMGENI

		<b>transport</b> Department: Transport Province of KwaZulu-Natal		GAZETTE LGKZNG22-2019-AUG REGION: ALL
1)	Application Nun	nber: APP0115355	2)	Gazette Number: LGKZNG22-2019-AUG
3)	Applicant: PZ H ID NO. 65020806 Association: SC		4)	Applicant Address: 9 MBOKODO DRIVE SOBANTU PM BURG 3201
5)	Existing Licence ID NO. NOT APF	e Holder: NOT APPLICABLE LICABLE	6)	Existing Licence Holder Address: NOT APPLICABLE
7)	Type of applicat	ion: NEW OPERATING LICENCE	8)	Operating Licence Number: LKNKZN015869
9)	Vehicle Type: M	NIBUS	10)	1 X 15 (SEATED) + 0 (STANDING)
11)	Region: UMGUN	IGUNDLOVU		
12.1	22066822068T00	049020 - SOBANTU TO FREEDOM SQUARE		
	INBOUND (FORWARD) FROM (ORIGIN): SOBANTU TERMINUS - SIKHOSANA/MENDI (KPR0195) VIA SIKHOSANA, RETURN, SIKHOSANA, PROMED, OHRTMANN, ECHO, BULWER, RETIEF, CHURCH, OLD MARKETTO (DESTINATION): FREEDOM SQUARE RANK NO.1 OFF - LONGMARKET (KPC007) OUTBOUND (RETURN) FROM (ORIGIN): FREEDOM SQUARE RANK NO. 1 OFF LONGMARKET (KPC0007) VIA LONGMARKET, RETIEF, BULWER, ECHO, OHRTMANN, PROMED, SIKHOSANA TO (DESTINATION): SOBANTU TERMINUS - SIKHOSANA/MENDI (KPR0195).			
12.2	22066822068T00	049021 - SOBANTU TO RETIEF STREET		
	RETIEF TO (DES TANK NO.4 CHU	SOBÁNTU TERMINUS - SIKHOSANA/MENDI (KPR01 TINATION): RETIEF STREET RANK NO.4-CHURCH T	O LONGMARKET	NA, RETURN SIKHOSANA, PROMED, OHRTMANN, ECHO, BULWER, (KPC0049)OUTBOUND (RETURN) FROM (ORIGIN): RETIEF STREET MANN, PROMED, SIKHOSANA TO (DESTINATION): SOBANTU

5		transport Department:		
Z	ALL STATE	Transport Province of KwaZulu-Natal		REGION: ALL
1)	Application Num	<b>ber:</b> APP0115357	2)	Gazette Number: LGKZNG22-2019-AUG
3)	Applicant: NJ NS ID NO. 49110354	SIBANDE	4)	Applicant Address: P O BOX 10211 MADADENI KWAZULU- NATAL 2951
5)	Existing Licence ID NO. NOT APP	• Holder: NOT APPLICABLE LICABLE	6)	Existing Licence Holder Address: NOT APPLICABLE
7)	Type of applicat	ion: NEW OPERATING LICENCE	8)	Operating Licence Number: LGKZN0103000522
9)	Vehicle Type: MI	NIBUS	10)	1 X 13 (SEATED) + 0 (STANDING)
11)	Region: AMAJUE	3A		
	FROM KWAHOFI RIVERSIDE HOU SECTION 1 RANN PROCEED STRA STATION MADAE NEW TOWNSHIP AND TURN RIGH LEFT AT KIRKLA SAME ROUTE TO TEXTILE INDUST RIGHT AT ROBO PROCEED STRA STREET, TURN R	SING AT FOUR WAY STOP PROCEED STRAIGHT VIA METT ( PROCEED STRAIGHT TURN LEFT AT KWAMAVUSO CORI IGHT TURN RIGHT AT EMBONGOLWENI CHURCH, VIA BP ( DENI AT ROBOT TURN RIGHT TO INGAGANE INTERSECTIO AT KEYWAY MOTORS (MASTUKUSA) ROBOT PROCEED S T INTO ALLEN STREET TO NEWCASTLE, VIA ARBOR PARK ND STREET, TURN RIGHT AT VOORTREKKER STREET PRO MADADENI TOWNSHIP. TURN RIGHT AT KEYWAY MOTOF RIES AND HEAVY ENGINEERING INDUSTRY), PROCEED S T VIA KARDBRO TESTING STATION, TURN RIGHT ENTER H GHT, TURN RIGHT AT BP GARAGE AND BRADROWS FURT	HE RIVERS HODIST CH NER HOUSS GARAGE VI NI, TURN R ITRAIGHT I TOWN HC DCEED STE RS ROBOT TRAIGHT E IARDWICK	IDE PROCEED STRAIGHT ON ROAD BETWEEN SECTION3 AND URCH VIA SECTIONI CLINIC AND TAXI RANK, TURN RIGHT AT E PROCEED STRAIGHT TURN LEFT AT LUTHERAN CHURCH A AMAJUBA DISTRICT OFFICE IKHWEZI SECTION AND VIA SAPS IGHT AT THE ROBOT CROSSING INGAGANE RIVER VIA MATUKUSA VIA RAILWAY STATION KARBOCHEM, TURN LEFT ENTER ROAD <b>N</b> I USES, PROCEED ON ALLEN STREET ENTER NEWCASTLE, TURN VIA RAILWAY STATION KARBOCHEM, TURN LEFT ENTER ROAD <b>N</b> I USES, PROCEED ON ALLEN STREET TAXI RANK RETURN WITH INTO ALBERT WESSWLS ROAD VIA EMABHODINI(NEWCASLE INGEN GARAGE VIA FOUR WAY STOP PROCEED STRAIGHT, TURN STREET, TURN LEFT AT KINGS HOTEL INTO HARDING STREET D ALLEN STREET PROCEED STRAIGHT, TURN LEFT AT KIRKLANDS SRMINUS STREET ENTER NEWCASTLE APPROVED TAXI RANK
12.2	FROM KWABEST AND 5), VIA WAL MAGISTRATES C RAILWAY STATIC STATION/NEWC/ STREET ENTER. (ISCOR PTY LTD TURN RIGHT AT PROCEED ON RC RIGHT TO INGAC LEFT ENTER RO. NEWCASTLE, TU	L TO WALL SHOP, VIA SURGERY, VIA EZINCWADINI, VIA M DFFICE, VIA POLICE STATION, TURN RIGHT AT INGAGANE SN, VIA KARBOCHEM, TURN LEFT OR ENTER M1 ROAD, TU ASTLE HIGH SCHOOL, TURN LEFT AT KIRKLAND STREET, APPROVED NEWCASTLE TAXI RANK. RETURN WITH SAMI ), TURN OFF. TURN LEFT AT EMATSHENI AMHLOPHE PRO T-JUNCTION, TURN LEFT AT ROBOT BEER WHOLESALE, I DAD, VIA SECTION 5, AMAJUBA COLLEGE, MAGISTRATES GANE INTERSECTION. AT KEWWAY MOTORS (MATUKUSA) AD 11 AND TURN RIGHT INTO ALLEN STREET TO NEWCAS	IAZIBUYE - INTERSEC JRN RIGHT TURN RIG E ROUTE T CEED STF ENTER RO. OFFICE AN ROBOT P STLE. VIA A REKKER S	AD INTERSECTION, RIGHT AT ZENZELE T-JUNCTION (BETWEEN TESTING STATION, LEFT OF RIGHT VIA AMAJUBA COLLEGE, VIA TION AND ROBOT. AT KEYWAY MOORS PROCEED STRAIGHT VIA TA ALLEN STREET, VIA ARBOR PARK, POLICE HT AT VOORTREKKER STREET PROCEED ACROSS TERMINUS O MADADENI TOWNSHIP OR FROM BESTER STOP T-DISJUNCTION VAIGHT VIA OLD KZT DEPOT, VIA WORLD OF PRAISE CHURCH, AD BETWEEN SECTION2 EAST AND SECTION 5 WEST, TURN RIGHT NO POLICE STATION PROCEED TO INSGAGNE T-JUNCTION, TURN ROCEED STRAIGHT VIA RAILWAY STATION KARBOCHEM, TURN RRBOR PARK TOWN HOUSES, PROCEED ON ALLEN STREET ENTER IREET PROCEED ACROSS TERMINUS STREET ENTER APPROVED
12.3	FROM N SECTIO CLINIC OR RIGH JUNIOR PRIMAR VIRGINIA SUPER TURN RIGHT EN CROSS-OVER IN TEXTILE INDUST STREET, TURN F	T. TURN RIGHT ENTER M SECTION. TURN RIGHT AT ROAD Y, TURN RIGHT ENTER L SECTION STRAIGHT TURN LEFT MARKET, VIA MADADENI LIGHT INDUSTRIES, VIA BINDA H TER MAIN ROAD P483 FROM NEWCASTLE TO OSIZWENI, I GAGANE RIVER TURN LEFT AT KEYWAY MOTORS ROBOT RIES EMABHODINI TO NEWCASTLE VIA PROTECTION SEF	O INTERSE ON ROAD IARDWARI BUFFALO F INTO ASII RVICE TUR	ROAD FROM PI STOP, VIA POST BOX, TURN LEFT AT STAFFORD CTION VIA DEDANGIFUNDE HIGH SCHOOL, TURN LEFT MUZIKAYISE BETWEEN SECTION7 AND SECTION 6 TO MADADENI BREWERY VIA E MOYOMUHLE TAXI RANK AND COMMUNITY CENTRE. AT ROBOT 'LATS AND UTRECHT TO NEWCASTLE AT INGAGANE ROBOT PHEPHE ROAD ENTER ALBERT WESSELS ROAD. VIA LIGHT AND IN RIGHT ALLEN STREET PROCEED TURN LEFT AT KIRKLAND IREET, ENTER APPROVED NEWCASTLE TAXI RANK. RETURN WITH
12.4	FROM R-SECTIO ZENZELE SHOPF AMAJUBA TECHI SERVICE, TURN ASIPHEPHE ROA ALTERNATIVE R FROM EGESINI S TURN LEFT AT L MADADENI HOSS TURN LEFT, ENT STATION, TURN TURN RIGHT, EN	PING COMPLEX, VIA MADADENI HOSPITAL, TURN RIGHT A NOLOGY CENTRE, TURN LEFT ENTER SECTION2, VIA AM/ LEFT AT INGAGANE INTERSECTION ROBOT ROAD483, VI/ AD, PROCEED STRAIGHT ENTER ALBERT WESSELS ROAD OUTE SECTION 7 R VIA KHULAKAHLE CRÈCHE, VIA MCEBOWOLV POST OFFICE BOX, TURN LEFT AT HOUSE L597, TURN RIC PITAL, TURN RIGHT AT ROAD INTERSECTION, VIA CRIPPL IER SECTION 2 ROAD, VIA AMAJUBA COLLEGE, VIA MAGIS RIGHT AT ASIPHEPHE ROAD, ENTER ALBERT WESSELS F	T INTERSE AJUBA COL A MATUKU , VIA EMAE VAZI PRIM/ GHT AT MAE E CENTRE E CENTRE TRATES C ROAD, VIA / T KIRKLAN	ARY SCHOOL, TURN RIGHT AT MCEBOWOLWAZI PRIMARY SCHOOL, ZULU HIGH SCHOOL, TURN LEFT AT ZENZELE SUPERMARKET, VIA , VIA EDUCATION CIRCUIT OFFICE, VIA AMAJUBA TECHNOLOGY, IFFICE AND SAPS STATION, PROCEED STRAIGHT, VIA IKHWEZI AMABHODINI PROCEED STRAIGHT, VIA PROTECTION SERVICES, D STREET, TURN RIGHT AT VOORTREKKER STREET, PROCEED
12.5	LISTER FARM/SI RIVER/BUTHELE MKHULUKHULU TURN LEFT AT L ENTERPRISE, TL MATERIAL SUPP NEWCASTLE TO ALBERT WESSEI RIGHT INTO ALL	ZI SHOP 1087, VIA HLONIPHANI REST ON THE RIGHT, ENT STORE, TURN RIGHT AT KUSAKUSA/SOMETHING XM SEC OKOTHWAYO BRICK BLOCKS, TURN RIGHT AT EKHAMDUZ JRN RIGHT AT MADADENI BREWERY VIA VIRGINIA SUPER LY STORE, STRAIGHT MOYOMUHLE TAXI RANK VIA COMM OSIZWENI UTRECHT- STRAIGHT ACROSS INGAGANE RIV S DRIVE OR STRAIGHT, VIA RAILWAY STATION KARBOCH	ER P1 SEC TION, VIA ZE LIQUOR MARKET, ' MUNITY CE ER ROBOT HEM OFF-F	AMILY PACK STORE, TURN RIGHT STRAIGHT, ACROSS THE THEKU CTION (MTN ARIAL) BUHLEBOMSHADO SHOP, TURN LEFT AT EYAKHO COMPLEX GO STRAIGHT VIA EKUPHAKAMENI STORE, STORE L SECTION, VIA MADODA BUTCHERY AND CAFÉ VIA MADADENI LIGHT TEXTILE INDUSTRIES, VIA BINDA BUILDING INTRE. AT ROBOT TURN RIGHT ENTER MAIN ROAD FROM TO THE NEXT ROBOT VIA KEYWAY MOTORS, RETURN RIGHT TO VAMP, TURN LEFT ENTER MI ABOUT 1 KILOMETER DRIVE TURN ET) TURN LEFT AT KIRKLAND STREET, TURN RIGHT AND DRIVE
12.6	FROM NEWCAST ACROSS TERMIN PROCEED STRA TURN LEFT AT C	NUS STREET, INTO VOORTREKKER STREET, TURN LEFT A IGHT VIA ARBOR PARK SUBURBS, TURN LEFT ENTER N11	T KIRKLAI ROAD PRO HE SAME	M NEWCASTLE TAXI RANK IN NEWCASTLE PROCEED STRAIGHT ND STREET, TURN RIGHT AT ALLAN STREET (MAIN STREET) DCEED STRAIGHT, TURN RIGHT INTO P#83 PROCEED STRAIGHT ROAD TO CAVERN ROBOT, TURN LEFT AT ROBOT, ENTER 1783 N ENTER 1784 ROAD PROCEED.

	24			
M		transport	GA	ZETTE
1		Department: Transport	LGKZN	IG22-2019-AUG
	ANSWARME SALVE	Province of KwaZulu-Nata	REGIO	N: ALL
12.7	FROM NEWCAS	N11, TURN LEFT TO HELPMEKKAR, TU	HT AT VOORTREKKER, TURN LEFT TO KIRKLAND STREET, TI IRN TO PETERS ROAD, TURN RIGHT TO COLENSE ROAD, TU I ENTER APPROVED ESTCOURT TAXI RANK. RETURN WITH T	RN LEFT TO RI03, ENTER
12.8	FROM NEWCAS		ACROSS TERMINUS STREET ENTER VOORTREKKER STREE VI1 JOIN CRAWCHAW STREET, TURN LEFT ENTER LADYSMIT	
12.9	FROM NEWCAS KIRKLAND STRE PETERS ROAD,	ET, TURN RIGHT ENTER ALLEN STREI TURN RIGHT TO COLENSO ROAD, TUF MNGENI ROAD ENTER APPROVED DU	ACROSS TERMINUS STREET, TURN RIGHT AT VOORTREKK ET PROCEED STRAIGHT, TURN RIGHT TO N1, TURN LEFT TO IN LEFT TO R103, TURN LEFT TO N3, TURN LEFT TO ALICE ST IRBAN TAXI RANK CORNER OF UMNGENI ROAD AND OSBOR	HELPMEKKAR, TURN RIGHT TO REET, TURN LEFT TO ALBERT ROAD
12.10	FROM MADADE	0057631 - MADADENI TO ALL SECTION NI SHOPRITE SHOPPING CENTRE TO A PRITE SHOPPING CENTRE.	S LL SECTIONS WITHIN MADADENI TOWNSHIP. PICK AND DRO	P TO AND FROM AND TURN TO
12.11	FROM TAXI RAI STREET, PROCE TURN RIGHT IN STRAIGHT VIA A	EED STRAIGHT TURN RIGHT AT DRAKE	T AT VOORTREKKER STREET TURN LEFT INTO KIRKLAND ST INSBURG DRIVE PROCEED STRAIGHT, VIA MONTE VISTA, TU GHT TURN RIGHT AT DRAKENSBURG DRIVE, TURN LEFT INTI IG CENTRE, TURN RIGHT AT ROBOT INTO ALLEN STREET PI(	IRN LEFT INTO AQUAMARINE DRIVE, O VICTORIA ROAD PROCEED
12.12	MADADENI TO S FROM MADADEI UTRECHT, TURI RIVER ENTER R STRAIGHT VIA E ENTER R618 RC	N RIGHT AT UTRECHT ROAD INTERSEO 33 AND R34 TO VRYHEID PROCEED ST BHEKUZULU TOWNSHIP ENTER R69 RC	CAVAN FARM ROBOT, TURN LEFT ROAD INTERSECTION EN TION ENTER R& ROAD PROCEED STRAIGHT VIA NHLAZADE RAIGHT AT CROSS ROADS BEFORE REACHING VRYHEID ON AD LOUWSBURG, PROCEED STRAIGHT VIA DRIEFONTEIN, V CT HOSPITAL TO NONGOMA TOWN PROCEED STRAIGHT ENT	LO SCHOOL, TURN LEFT AT BLOOD NREACHING R34 ROAD PROCEED IA CORONATION, TURN RIGHT
12.13	FROM MADADE VOORTREKKER LEFT INTO N11 F INTERSECTION BP GARAGE ON STRAIGHT VIA M	STREET, TURN LEFT AT KIRKLAND ST ROAD PROCEED STRAIGHT TURN RIG ENTER R34 ROAD PROCEED STRAIGH ROAD TO VRYHEID, TURN RIGHT AT C IELMOTH, TURN LEFT AT ENKWALINI N	ANK. FROM NEWCASTLE TAXI RANK PROCEED ACROSS TEF REET, TURN RIGHT AT ALLEN STREET PROCEED STRAIGHT T TO P483 ROAD VIA BLAAUBOSCH OSIZWENI TO UTRECHT T TURN LEFT AT BLOODRIVER ENTER R33 ROAD AND R34 PF ROSS ROADS BEFORE ENTERING VRYHEID PROCEED ON R JOUNDULU AREA PROCEED STRAIGHT ON R34 ENTER EMPAN IPANGENI, RETURN SAME ROUTE TO MADADENI SECTION6 I	VIA ARBOR PARK SUBURB, TURN , TURN RIGHT AT UTRECHT ROAD ROCEED STRAIGHT VIA STILWATER 84 ROAD VIA VRYHEID PROCEED NGENI MAIN ROAD TURN RIGHT AT
12.14		0057656 - NEWCASTLE TO FRANKFORT		
	AND TURN LEFT	TO ROAD R34 TURN RIGHT TO R103 A	KER STREET AND TURN LEFT TO34 KIRKLAND STREET AND ND TURN LEFT TO R34 ENTER WITH BACK STREET FRANKFO IK IN FRANKFORT AND RETURN USING THE SAME ROUTE.	
12.15		0057662 - NEWCASTLE TO NORMANDE	EN STREET TURN LEFT WITH SUTHERLAND STREET TURN RIGH	
	LENNOXTON WI	TH ROAD P39 TO NORMANDIEN PICK	ND DROP RETURNING USING SAME ROUTE.	
12.16	FROM NEWCAS		STREET TURN LEFT TO 34 KIRKLAND STREET AND TURN LEF DAD AND TURN LEFT TO UTRECHT INTO APPROVED TAXI RA	
12.17		0057664 - NEWCASTLE TO DUNDEE.		
	TURN RIGHT EN	ITER ALLEN STREET, PROCEED TURN T TURN LEFT TO DUNDEE ENTER LANI	ACROSS TERMINUS STREET, ENTER VOORTREKKER STREE LEFT TO NI 1 PROCEED STRAIGHT TURN LEFT TO R621 VIA N MAN STREET TURN LEFT ENTER DUNDEE APPROVED TAXI	IDH ENTER PROCEED STRAIGHT VIA
12.18	FROM MADADEL COLLEGE, MAG KWASBALI TAVE STRAIGHT TO B INGAGANE ROA (MATUKUSA) RO NEWCASTLE IN	ISTRATE OFFICE. OR FROM MADADEN ERN (BETWEEN2 AND 3), TURN LEFT M P GARAGE, AMAJUBA DISTRICT MUNI D INTERSECTION. TURN RIGHT AT THI BOT PROCEED STRAIGHT TO RAILWA TO ARBOR PARK TOWN HOUSES, PRO ER STREET PROCEED ACROSS TERM	WCASTLE JRN LEFT INTO BEER WHOLESALE, TURN RIGHT AT ROBOT, I LIBRARY, TURN RIGHT TO ROAD INTERSECTION BETWEEN ETHODIST CHURCH, PROCEED TO SECTION 1 CLINIC, KHUZ/ CIPALITY OFFICE, IKHWEZI SECTION/POLICE STATION, TURN E ROBOT CROSSING INGAGANE RIVER TO MATUKUSA NEW Y STATION KARBOCHEM. TURN LEFT ENTER ROAD M1 AND I CEED ON ALLEN STREET ENTER NEWCASTLE. TURN LEFT A INUS STREET ENTER APPROVED NEWCASTLE TAXI RANK. R	SECTION2 AND 3, TURN LEFT TO ANI SHOPPING CENTRE, PROCEED N RIGHT AT ROBOT, TURN RIGHT TO TOWNSHIP AT KEYWAY MOTORS RIGHT INTO ALLEN STREET TO T KIRKLAND STREET, TURN RIGHT
12.19	FROM MADADE BHEKUKUPHIW/ KWASBALI TAVE MUNICIPALITY ( ENTER ROAD 04 ENTER RIGHT A TURN RIGHT AT	A RESTAURANT, LEFT AT EHASHINI ST ERN, TURN LEFT AT METHODIST CHUR PFFICE, INTO IKHWEZI SECTION, TO M 183 FROM UTRECHT, OSIZWENI TO NE LLEN STREET AT KEYWAY MOTORS P ALLEN STREET TO NEWCASTLE, PRO	O NEWCASTLE ITSHENI AMHLOPHE TO ENYOKENI SECTION3, TURN LEFT V OP TO ST JOHN CHURCH, TURN RIGHT TOWARDS SHOPRITE CH, TO CLINIC NOI AT SECTION 1 TO SECTION1, TURN LEFT ADADENI POLICE STATION, TURN RIGHT AT ROBOT, RIGHT A WCASTLE, TURN RIGHT AT KEYWAY MOTORS TO EMABHODI ROCEED STRAIGHT, INTO RAILWAY STATION, KARBOCHEM ( CEED ON ALLEN STREET, TURN LEFT AT KIRKLAND STREET R APPROVED NEWCASTLE TAXI RANK. RETURN WITH SAME	E CENTRE, RIGHT AT CLINIC NØ, TO AT BP GARAGE, TO AMAJUBA IT INGAGANE INTERSECTION ROBOT I, PROTECTION SERVICE TURN OFF-RAMP TURN LEFT ENTER 11, , TURN RIGHT AT VOORTREKKER
	ENTER N11, TUP	T SAME AS ABOVE BUT AT KEYWAY M RN RIGHT AT ALLEN STREET TO NEWC	OTORS PROCEED STRAIGHT, TO RAILWAY STATION, TO KAF ASTLE, PROCEED STRAIGHT INTO ARBOR PARK SUBURBS F SAME ROUTE TO MADADENI TOWNSHIP.	

1	1/2/4			
		transport		GAZETTE
Sh		Department: Transport		LGKZNG22-2019-AUG
$\sim$	ANSWALLINE SAMIL	Province of KwaZulu-Nata	al	REGION: ALL
12.20	FROM ZENZELE FOR DEAF, TUR POLICE STATIO TOWNSHIP. AT ROBOT, PROCE OFFICE, VIA KH MADADENI POL PROCEED STRA TEXTILE INDUS PROCEED TURN KHUZANI SHOP	IN LEFT CLINIC NO.5, SECTION5, VIA N N, TURN RIGHT TO INGAGANE INTER: KEWAY MOTORS (MATUKUSA) ROBO ED. TURN LEFT AT CLINIC3 SECTION UZANI SHOPPING CENTER, LEFT AT E ICE STATION ROBOT, PROCEED STR: NIGHT, TURN AT KEWAY MOTORS INT TRIES OFFLOAD AND LOAD ALL AROU V LEFT AT CLINIC3 SECTION 3 VIA KW PING CENTER, LEFT AT BP GARAGE V	(TEXTILE INDUSTRY) MADADENI HOSPITAL, TURN LEFT AT THOKOZA S ITOBEKO L. P. SCHOOL, TURN LEFT OR RIGHT AMA SECTION, TURN RIGHT AT THE ROBOT CROSSING TURN RIGHT AT INTERSECTION BETWEEN AND 2 3 VIA KWASIBALI TAVERN, TURN LEFT AT METHOD SP GARAGE, VIA MAGISTRATE VIA AMAJUBA DISTR AIGHT TURN RIGHT INTO 1483 ROAD TO MATUKUSA O ASIPHEPHE ROAD PROCEED STRAIGHT ENTER / JND TEXTILE INDUSTRIES OR RETURN WITH SAME (ASBALI TAVERN, LEFT AT METHODIST, VIA SECTIC //A MAGISTRATES OFFICE VIA AMAJUBA DISTRICT OR RETURN WITH SAME ROUTE TO APPROVED C	AJUBA COLLEGE, VÍA MAGISTRATE OFFICE, VIA INGAGANE RIVER, VIA MATUKUSA NEW TOWARDS BEER WHOLESALE, TURN LEFT AT DIST, VIA SECTION I, VIA AMAJUBA DISTRICT ICT, VIA IKHWEZI SECTION, TURN RIGHT AT A NEW SETTLEMENT (PICK AND DROP) ALBERT WESSELS DRIVE TO NEWCASTLE ROUTE TO MADADENI APPROVED TAXI RANK. DNI, VIA AMAJUBA DISTRICT OFFICE, VIA VIA IKHWEZI SECTION, RIGHT AT MADADENI
12.21	FROM BREWER TURN RIGHT AC STRAIGHT, TUR INTERSECTION AMAJUBA TECH PROCEED STRA RAILWAY STATI HOUSES, PROC ACROSS TERMI	ROSS ROAD MOYOMUHLE TAXI RANI IN LEFT ZENZELE SHOPPING CENTER SHORT HOMES. VIA CRIPPLE CENTR INOLOGY CENTRE, LEFT ENTER ROAI AIGHT TO INGAGANE RIVER, VIA MATT ON, KARBOCHEM, TURN LEFT ENTER EED ON ALLEN STREET ENTER NEW NUS ENTER APPROVED NEWCASTLE	VERN (KWAMSIMANGO), TURN LEFT AT BREWERY, K, TURN RIGHT AT KWADLAMINI CORNER HOUSE E AT SECTION5, PROCEED BETWEEN SECTION5 AN E VIA EDUCATION (OFFICE CIRCUIT OFFICE) ROAD D FROM OLD KZT DEPOT, BEER WHOLESALER, VIA JKUSA NEW TOWNSHIP, AT KEWAY MOTORS (MAT ROAD N1 AND RETURN RIGHT INTO ALLEN STREE CASTLE, TURN LEFT AT KIRKLAND STREET, TURN I TAXI RANK. RETURN WITH SAME ROUTE TO MAD	SETWEEN HOSPITAL AND SECTION6, PROCEED ID MADADENI HOSPITAL. TURN RIGHT AT ROAD DETWEEN SECTION5 OPENING VELD, VIA AMAJUBA COLLEGE, VIA MAGISTRATE OFFICE UKUSA) ROBOT PROCEED STRAIGHT VIA ET TO NEWCASTLE, VIA ARBOR PARK TOWN RIGHT AT VOORTREKKER STREET, PROCEED
12.22		00057620 - MADADENI (JOBSTOWN / E	,	
	PRIMARY SCHO VIA ISCOR HOS PROCEED STRA MASONDEZA. A CLINIC, TURN R SECTION 1 TAX	IOL, PROCEED ACROSS THEKU RIVIA TEL (INGQAYI HOSTEL) PROCEED SI IGHT TURN LEFT SHOPRITE CHECKE LTERNAIVE ROUTE FROM KWAMDLAI IGHT AT ROAD INTERSECTION PROC I RANK VIA EKHUZANI, VIA EMBONGO ICEED STRAIGHT ENTER MAGISTRAT	DN ROAD D1335, VIA ZUKA TRUST FARM, TURN LEF MASKRAAL PROCEED STRAIGHT, ENTER SECTION RAIGHT TURN LEFT AT EMATSHENI AMHLOPHE, TL IRS ENTER CHECKERS APPROVED TAXI RANK OFF .OSE CORNER HOUSE PROCEED STRAIGHT VIA CL EED STRAIGHT VIA KWASIBALI TURN LEFT AT MET LWENI, VIA BP GARAGE, VIA IKHWEZI SECTION, VIA 'E AND WELFARE OFFICE PARKING AND LOAD / OF	N MADADENI, TURN RIGHT AT ISCOR HOSTEL, JRN RIGHT AT CORNER HOUSE KWAMDLALOSE -LOAD AND RETURN WITH SAME ROUTE TO HECKERS SHOPPING CENTER, VIA SECTION3 HODIST CHURCH PROCEED STRAIGHT VIA A MADADENI POLICE STATION AT THE ROBOT
12.23	2202BR2202BR0	00057621 - MADADENI TO MADADENI (	SIBHASHA KILBARCHAN)	
		STLE TAXI RANK, TURN LEFT INTO TE ALLEN STREET.	RMINUS STREET, TURN RIGHT AT VOORTREKKER	STREET, TURN LEFT AT KIRKLAND STREET, ANI
	ALTERNATIVE.			
	HOSPITAL NEW VILLAGE RETUR INGAGANE ROA PROCEED STRA	CASTLE PRISON TURN RIGHT INTO A RN SAME ROUTE ACROSS N11, LEFT II D, TURN LEFT TO KILBARCHEN GOLF	MINUS STREET, TURN LEFT AT SUTHERLAND STR LLEN STREET, PROCEED TURN RIGHT INTON 1 LAE NTO KILBARCHEN VILLAGE, TURN LEFT AT4TH AVE CLUB RETURN SAME ROUTE TURN LEFT, AT BUTH RN LEFT INTO INGAGANE CLUB INTO 3RD AVENUE	DYSMITH ROAD, TURN RIGHT TO INDIAN ENUE RETURN SAME ROUTE TURN LEFT INTO HELEZI STREET VIA OLD POWERSTATION.
	ALTERNATIVE.			
	STREET, PROCE STREET PROCE MADADENI, OSI STRAIGHT ENTE	EED STRAIGHT TURN LEFT AT SUTHE EED STRAIGHT TURN RIGHT ALLEN SI ZWENI AND UTRECHT, TURN RIGHT K ER VEZIBUHLE SETTLEMENT (KNOWN	CROSS TERMINUS STREET, TURN LEFT AT VOORTF RLAND STREET VIA PICK N PAY SHOPPING CENTE REET VIA ARBOR PARK SUBURB, TURN LEFT ENT (ARBOCHEM VIA KARBOCHEM PROCEED STRAIGH I AS EMPONGPONGWENI) RETURN WITH THE SAM ALLANGEIGCH AND RETURN AND TURN LEFT TO V	R VIA TECHNIKON SA. TURN LEFT AT HOSPITAL ER N1 TURN RIGHT INTO P483 ROAD TO T VIA ROY POINT CEMETERY, PROCEED E ROUTE TO NEWCASTLE APPROVED TAXI
12.24	FROM MADADE MUNICIPALITY ( METHODIST CH AT KWAMABOY, CLINIC, AND PR SHOPPING CEN AMAZULU HIGH TURN RIGHT AT MILE STOP, VIA QHUBIMFUNDO HLANGANANI SI (OSIZWENI) ANI HOMES HOUSIN THE THIRD ROA HOUSE, VIA 5 S	DFFICES. TURN RIGHT AT BP GARAGI URCH. SECTIONS 1 PROCEED STRAIG A. VIA EHASHINI STOP. VIA ST HOHN I OCEED VIA MADADENI LIBRARY, VIA ITER, TURN RIGHT AND TURN LEFT VI SCHOOL, TURN RIGHT AT ROAD INTE MADADENI BREWERY VIA MOYOMUI BLAAUBOSCH AREA, TURN RIGHT AT S. P. SCHOOL AND VIA XOLANI HIGH HOPPING CENTRE, PROCEED STRAIG O S.A.P.S. STATION, TURN LEFT PROC IG, TURN RIGHT AT MATSHEKETSHED D FROM KHUZANI SHOPPING CENTR TAR CENTRE AND FIRE STATION OSIZ	AGISTRATE OFFICE, MADADENI TOWNSHIP, TURN I E PROCEED STRAIGHT VIA IMBONGOLWENI CHURG SHT AT FOUR WAY STOP ON ROAD BETWEEN RIVE CHURCH, TURN RIGHT AT CHECKERS SHOPPING C BEER WHOLESALE DEPORT, VIA MAZIBUYE TESTI A MADADENI HOSPITAL ROAD BETWEEN SECTION RSECTION (ROAD BETWEEN SECTION6 AND SEC 'ILE TAXI RANK, TURN LEFT AT THE ROBOT ENTER 'EMPANGENI, TURN LEFT ENTER OSIZWENI TOWN SCHOOL. TURN RIGHT AT KWAMASHU STOP. TURI SHT, TURN RIGHT AT ROAD INTERSECTION VIA OSI SEED STRAIGHT TO TOP TANK, TURN LEFT KWAMB II SECTION, VIA KWA BOB SHOPPING CENTRE, ANI E, TURN RIGHT VIA KWAMAKHANYA SHOPPING CE ZWENI, AND TURN RIGHT AT T.V. LIQUOR STORE. F MPINI RETURN SAME ROUTE TO MADADENI TOWN	CH, VIA KHUZANI SHOPPING CENTRE VIA ERSIDE HOUSES AND SECTIONS TURN RIGHT SENTER VIA CLINIC SECTIONS, TURN LEFT AT NG STATION. PROCEED STRAIGHT, AT ZENZELE IG AND MADADENI HOSPITAL, TURN LEFT AT TION7), VIA MADODA SHOPPING ENTERPRISE, ROAD TO OSIZWENI AND UTRECHT VIA NINE ISHIP (SOUTH), PROCEED STRAIGHT VIA N LEFT AT MPHAZIMA RESTAURANT AND ZWENI BUSINESS ARE, VIA POST OFFICE HOKO (SAND SUPPLY DEPORT) VIA LONG D MASKOPHASINI, TURN LEFT AT DEPOT. ON INTER, TURN RIGHT AT KWA VILAKAZI CORNER ROCEED STRAIGHT VIA KAKALASPAN AREA
12.25	2100F52202BQ0	0057623 - NEWCASTLE TO NEWCAST	LE (IMPONDO/BAHLOKAZI)	
	STREET, VIA PIO PROCEED VIA C CHEMSFORD R CHEMPSFORD I SAME ROAD R6 RIGHT AT CHEL	CK N PAY SHOPPING CENTRE, PROCE SALTEX GARAGE (PETROL), VIA RICH- OAD, VIA FARMERS ASSOCIATION AU ROAD, PROCEED STRAIGHT. AT CHEN 21 FROM HAIGH SCHOOL VIA CHEMS MSFORD DAM. RETURN WITH THE SA	GHT AT TERMINUS STREET, TURN LEFT AT GURTH EED STRAIGHT VIA CAPRICORNA HOTEL, ENTER B /IEW CIVIC HALL, VIA BABS SCRAP YARD, VIA NCAI CTION SALE, TURN RIGHT TO ROAD B02 TO EKUS /IPSFORD DAM, TURN RIGHT INTO ROAD F021 TO B FORD WATER WORKS. RETURN WITH THE SAME R ME ROUTE TO NEWCASTLE APPROVED TAXI RANI	OUNDARY STREET AT LENOXTON TOWNSHIP, NDU COMBINED SCHOOL, TURN LEFT AT ENI YOUTH DEVELOPMENT CENTRE, ENTER IAHLOKAZI HIGH SCHOOL. RETURN WITH THE OUTE FROM GIJIMA SCHOOL F621, TURN
12.26	FROM APPROVI KIRKLAND STRE P483 ROAD VIA RIVER PROCEE	EET, TURN RIGHT AT ALLEN STREET I OSIZWENI TO UTRECHT, TURN RIGH D STRAIGHT ACROSS R33 ROAD ENT	EED STRAIGHT ACROSS TERMINUS STREET INTO \ PROCEED STRAIGHT, VIA ARBOR PARK SUBURB. T I AT UTRECHT ROAD INTERSECTION ENTER ROAD ER P54 ROAD TO NQUTHU, TURN LEFT AT KWAGRJ NDLO TAXI RANK. RETURN SAME ROUTE TO NEWC	URN LEFT ENTER MI ROAD, TURN RIGHT INTO 184 ROAD. PROCEED STRAIGHT AT BLOOD ACE SHOPPING CENTRE PROCEED STRAIGHT

		<b>transport</b> Department: Transport Province of KwaZulu-Nat	AL REGION: ALL
12.27	FROM APPROVE KIRKLAND STRE INTO P483 ROAL	EET, TURN RIGHT AT ALLEN STREET O VIA OSIZWENI ROAD TO UTRECHT, ROSSROAD PROCEED ACROSS R33	EED STRAIGHT ACROSS TERMINUS STREET INTO VOORTREKKER STREET, TURN LEFT AT PROCEED STRAIGHT, VIA ARBOR PARK SUBURB, TURN LEFT ENTER MI ROAD THEN TURN RIGHT TURN RIGHT AT UTRECHT ROAD INTERSECTION ENTER B4 ROAD. PROCEED STRAIGHT AT ROAD ENTER P54 ROAD TO NQUTHU APPROVED TAXI RANK DESTINATION, RETURN SAME ROUTE
12.28	2202BQ2207J810057637 - NEWCASTLE TO PAULPIETERSBURG FROM NEWCASTLE TAXI RANK, PROCEED STRAIGHT ACROSS TERMINUS STREET INTO VOORTREKKER STREET PROCEED STRAIGHT, TURN LEFT AT KIRKLAND STREET, TURN RIGHT AT ALLEN STREET PROCEED STRAIGHT VIA ARBOR PARK SUBURB, TURN LEFT ENTER 11 ROAD PROCEED STRAIGHT, TURN RIGHT INTO P483 VIA OSIZWENI TO UTRECHT, TURN RIGHT AT UTRECHT ROAD INTERSECTION ENTER 124 ROAD PROCEED STRAIGHT, TURN LEFT AT BLOOD RIVER ENTER 183 ROAD AND R34 PROCEED STRAIGHT TO VRYHEID, TURN LEFT AT STILWATER BP GARAGE PROCEED STRAIGHT ENTER R33 ROAD TO PAULPIETERSBURG TURN RIGHT AT KRUGER STREET PROCEED STRAIGHT ENTER PAULPIETERSBURG TAXI RANK. RETURN SAME ROUTE TO NEWCASTLE.		
12.29	2202BQ2100HB10057641 - NEWCASTLE TO PONGOLA FROM NEWCASTLE TAXI RANK PROCEED STRAIGHT ACROSS TERMINUS STREET TURN LEFT AT KIRKLAND STREET TURN RIGHT AT ALLEN STREET (MAIN STREET) PROCEED STRAIGHT TO ARBOR PARK SUBURB TURN LEFT ENTER M1 ROAD, PROCEED STRAIGHT TURN RIGHT INTO R483 TO OSIZWENI, UTRECHT TURN RIGHT AT UTRECHT ROAD INTERSECTION ENTER R34 ROAD PROCEED STRAIGHT TURN LEFT AT BLOODRIVER ROAD INTERSECTION ENTER R33 AND R34 PROCEED STRAIGHT TO STILWATER BP GARAGE TURN RIGHT AT CROSS ROAD BEFORE REACHING VRYHEID PROCEED ON R34 TO BHEKZULU TOWNSHIP ENTER R69 ROAD TO LOUWSBURG TURN LEFT AT ROAD INTERSECTION ENTER R66 ROAD TO MAGUDU, TURN LEFT ENTER N2 ROAD PROCEED STRAIGHT ENTER PONGOLA TAXI RANK RETURN SAME ROUTE TO NEWCASTLE.		
12.30	FROM KWAHOF RIVERSIDE HOU SECTION 1 RAN PROCEED STRA STATION MADAI STATION MATU ENTER ROAD N NEWCASTLE, TU	ISING AT FOUR WAY STOP PROCEEL K PROCEED STRAIGHT, TURN LEFT NGHT, TURN RIGHT EMBONGOLWEN DENI AT ROBOT, TURN RIGHT TO ING KUSA NEW TOWNSHIP AT KEYWAY M 11 AND TURN RIGHT INTO ALLEN STF	INTERNET HOUSING AND THE RIVERSIDE PROCEED STRAIGHT ON ROAD BETWEEN SECTION3 AND D STRAIGHT VIA METHODIST CHURCH VIA SECTIONI CLINIC AND TAXI RANK, TURN RIGHT AT AT KWAMAVUSO CORNER HOUSE PROCEED STRAIGHT, TURN LEFT AT LUTHERAN CHURCH CHURCH, VIA BP GARAGE, VIA AMAJUBA DISTRICT OFFICE IKHWEZI SECTION AND VIA SAPS AGANE INTERSECTION, TURN RIGHT AT THE ROBOT CROSSING INGAGANE RIVER VIA RAILWAY IOTORS (MATUKUSA) ROBOT PROCEED STRAIGHT VIA RAILWAY STATION KARBOCHEM, TURN LEF REET TO NEWCASTLE, VIA ARBOR PARK TOWN HOUSES, PROCEED ON ALLEN STREET TAXI
	ENGINEERING II KARDBRO TEST TURN RIGHT AT RIGHT INTO VOO	NDUSTRY. PROCEED STRAIGHT VIA ING STATION, TURN RIGHT ENTER H BP GARAGE AND BRAD LOWS FURN	ERT WESSELS ROAD VIA EMABHODINI NEWCASTLE TEXTILE INDUSTRIES AND HEAVY ENGINE GARAGE. VIA FOUR WAY STOP PROCEED STRAIGHT, TURN RIGHT AT ROBOT VIA ARDWICK STREET, TURN LEFT AT KINGS HOTEL INTO HARDING STREET PROCEED STRAIGHT, ISHERS, INTO ALLEN STREET PROCEED STRAIGHT, TURN LEFT AT KIRKLAND STREET, TURN AIGHT ACROSS TERMINUS STREET ENTER NEWCASTLE APPROVED TAXI RANK. RETURN WITH

		<b>transport</b> Department: Transport Province of KwaZulu-Natal		GAZETTE LGKZNG22-2019-AUG REGION: ALL
1)	Application Nur	nber: APP0115359	2)	Gazette Number: LGKZNG22-2019-AUG
3)	Applicant: SE Z ID NO. 72070304 Association: KV		4)	Applicant Address: 10 DIAGONAL STREET DESAINAGAR 4399
5)	Existing Licenc ID NO. 68122005	e Holder: MT GAMEDE 518084	6)	Existing Licence Holder Address: F1452 MAHLASE ROAD NTUZUMA TOWNSHIP KWA-ZULU NATAL 4359
7)	Type of applicat	tion: NORMAL TRANSFER	8)	Operating Licence Number: LGKZN1403000574
9)	Vehicle Type: M	INIBUS	10)	1 X 15 (SEATED) + 0 (STANDING)
11)	Region: GREAT	ER NORTH		
12.1	2206UW2206RK	00048170 - KWA-MASHU TO PINETOWN		
	MALANDELA RO	AD, INANDA ROAD, INANDA HIGHWAY, RIGHT INTO THI	E M9, ALONG	M19,LEFT INTO SHEPSTONE ROAD, INTO BEVISS ROAD, RIGHT EET AND PROCEED TO THE TAXI RANK IN HILL STREET.
12.2		0048164 - FROM KWAMASHU SECTIONS C,D,& B,K & J A		
	2.1 C, D & B:			
	UBUBANE ROAD ROAD, INTO INA		AY (N3) ALOI	AMANZIMTOTI ROAD, LEFT INTO MALANDELA ROAD, INTO INANDA NG WESTERN FREEWAY (N3), LEFT TO BEREA ROAD NORTH, OLD ., LEFT INTO FIELD TO SOLDIER'S WAY TAXI RANK.
	ALTERNATIVEL	<i>(</i> .		
	FROM COMMER	CIAL ROAD, RIGHT GARDNER STREET, RIGHT INTO PIN	NE STREET IN	ITO WESTERN FREEWAY.
	ALTERNATIVEL	1.		
	MALANDELA RC	AD, M25, N2, INTO WESTERN FREEWAY (N3).		
	2.2 K & J			
	MKHIWANE ROA RIGHT INTO N2	D, RIGHT INTO NYALA ROAD, INTO UNDLONDLO ROAD	, RIGHT INTC O WESTERN	T INTO MPANGELE ROAD, LEFT INTO MCAKA ROAD, LEFT INTO ) MALANDELA ROAD, INANDA ROAD, INTO INDANDA HIGHWAY, FREEWAY (N3), LEFT TO BEREA ROAD NORTH,INTO OLD DUTCH NTO FIELD, TO SOLDIER'S WAY TAXI RANK.
	ALTERNATIVEL	(		
	FROM COMMER	CIAL ROAD, RIGHT INTO GARDNER STREET, RIGHT INT	O PINE STRE	EET TO WESTERN FREEWAY.
	ALTERNATIVEL	1.		
	MALANDELA RC	AD, M25, N2, INTO WESTERN FREEWAY (N3).		
	2.3. L & M:			
	MALANDELA RC FREEWAY (N3),	AD, INTO INANDA ROAD, INTO INANDA HIGHWAY, RIGH	IT INTO N2 WE	TO ZULU ROAD, LEFT INTO NTOMBELA ROAD, RIGHT INTO ESTERN FREEWAY (N3) EAST BOUND, ALONG TO WESTERN SHT INTO GREY STREET, LEFT INTO COMMERCIAL, LEFT INTO FIELD
	ALTERNATIVEL	<i>(</i> .		
	FROM COMMER	CIAL ROAD, RIGHT INTO GARDNER STREET, RIGHT INT	O PINE STRE	EET TO WESTERN FREEWAY.
	ALTERNATIVEL	1.		
	MALANDELA RC	AD, M25, N2, INTO WESTERN FREEWAY (N3).		
	ALTERNATIVEL	<i>(</i> .		
	MAKHATHINI RO WESTERN FREE	DAD, LEFT INTO MLANGENI ROAD, LEFT INTO NTOMBEL	A ROAD INTO AY (NB), LEFT	D, RIGHT INTO SIBISI ROAD, INTO MKHWANAZI ROAD, LEFT INTO D INANDA ROAD, INTOINANDA HIGHWAY, RIGHT INTO 🛚 INTO TO BEREA ROAD NORTH, INTO OLD DUTCH ROAD, ALICE STREET, D SOLDIER'S WAY TAXI RANK.
	ALTERNATIVEL	<i>ſ</i> .		
	FROM COMMER	CIAL ROAD, RIGHT INTO GARDNER STREET, RIGHT INT	O PINE STRE	EET TO WESTERN FREEWAY.
	ALTERNATIVEL	<i>(</i> .		
	MALANDELA RC	AD, M25, N2 INTO WESTERN FREEWAY (N3).		

		<b>transport</b> Department: Transport Province of KwaZulu-Natal		GAZETTE LGKZNG22-2019-AUG REGION: ALL
12.3	2206UW21004R	00048158 - KWA-MASHU TOWNSHIP TO I	DURBAN	
	ALONG THE WE	SHU TAXI RANK, INTO MALANDELA ROA STERN FREEWAY (N3), LEFT INTO BERE LEFT INTO FIELD STREET TO SOLDIER'S		, RIGHT INTO №, INTO WESTERN FREEWAY (№) E STREET, RIGHT INTO GREY STREET, LEFT INT(
			ER STREET, RIGHT INTO PINE STREET TO WEST	
		'S WAY TAXI RANK, TO FIELD STREET, DFF-RAMP, INANDA HIGHWAY, MALANDI		E ROAD, INTO WESTERN FREEWAY (8), INTO N2,
12.4	2206UW2206UW	/00048169 - KWA-MASHU TO STANGER		
	ALONG MALANE	DELA ROAD, RIGHT INTO M25, LEFT INTO ET, RIGHT INTO WICK STREET, RIGHT IN	OVED TAXI RANK IN STANGER TO VERULAM ) THE N2, ALONG THE N2 LEFT INTO M41, ALONG ITO R102, PROCEED ALONG R102, PROCEED ALO	G THE M41 RIGHT INTO WICK STREET, LEFT INTO ONG R102 TO STANGER DIRECT AND RETURN.
12.5		00048173 - KWA-MASHU TO POINT		
		M KWA-MASHU TAXI RANK INTO MALAN NTO BRICKHILL ROAD, INTO POINT ROAI	DELA ROAD, INTO 1025 INTO NORTH COAST ROA D, DIRECT AND RETURN.	AD, INTO UMGENI ROAD, LEFT INTO ARGYLE
		ROM POINT ROAD, RIGHT INTO BAY TER MALANDELA ROAD, INTO KWA-MASHU	RACE ROAD, RIGHT INTO STANGER STREET, IN TAXI RANK.	ITO ARGYLE ROAD, INTO UMGENI ROAD, INTO
12.6	2206UW2206UD	00048176 - KWA-MASHU TOWNSHIP TO	KWA-MASHU L & M	
	FROM KWA-MA	SHU TO CROSSROADS.		
			ELA ROAD, LEFT INTO BHEJANE ROAD, RIGHT IN DAD, LEFT INTO NTOMBELA ROAD INTO MALANI	
	10.2 FROM KWA	A-MASHU TO M SECTION (NHLUNGWANE	Ξ).	
			LEFT INTO BHEJANE ROAD, LEFT INTO NYALA F NTUZUMA ACCESS ROAD, RIGHT INTO M25, INTO	ROAD LEFT INTO MPUKANE ROAD, RIGHT INTO D BESTER TAXI RANK AND RETURN ALONG THE
	10.3 FROM KWA	A-MASHU TO BESTER		
			DELA ROAD, INTO BHEJANE ROAD, LEFT INTO S DAD, TO BESTER RANK AND RETURN ALONG TH	
	10.4 FROM KWA	A-MASHU TO L SECTION		
	KWA-MASHU TA LEFT INTO IMBO	AXI RANK INTO MALANDELA ROAD, INTO ONDWE ROAD, LEFT INTO PHITHI ROAD,	BHEJANE ROAD, LEFT INTO NYALA ROAD, INTO DIRECT AND RETURN.	O MBONDWE ROAD, RIGHT INTO INGCEBO DRIVE,
	10.5 FROM KWA	A-MASHU TAXI RANK TO N SECTION.		
			D, INTO BHEJANE ROAD, LEFT INTO NYALA ROA INTO UMATHINTA DRIVE, LEFT INTO IBOHLOLC	
	10.6 KWA-MASH	IU TAXI RANK TO K & J.		
	FROM KWA-MAS INTO PHOTHWE AND RETURN T	E ROAD, LEFT INTO QOPHAMUTHI ROAD	D, RIGHT INTO MKHIWANE ROAD, LEFT INTO MC , LEFT INTO SAGWACA ROAD, RIGHT INTO NKO	CAKA ROAD, RIGHT INTO MPANGELE ROAD, LEFT INJANE ROAD LEFT INTO MALANDELA ROAD,
12.7	2206UW2206RK	00048168 - KWA-MASHU TO PINETOWN		
	MALANDELA RO	DAD, LEFT INTO BHEJANE ROAD, ALONG	PPROVED TAXI RANK IN PINETOWN VIA BESTEI 5 BHEJANE ROAD, LEFT INTO SIBISI ROAD, RIGH 5 ON- RAMP AND PROCEED TO BESTER'S TAXI I	
		DELA ROAD, LEFT INTO BHEJANE ROAD ROSSROADS TAXI RANK.	, RIGHT INTO ZULU ROAD, LEFT INTO NTOMBEL	A ROAD, LEFT INTO MALANDELA ROAD AND
	THE N2, RIGHT			LANDELA ROAD, INTO INANDA ROAD, RIGHT INT( , LEFT INTO CROMPTON ROAD, RIGHT INTO HILL
12.8		00048172 - KWA-MASHU TO VERULAM		
	ALONG R102, R ALONG R102, R LEFT INTO BHU STATION.	IGHT INTO WICKS STREET, LEFT INTO IF IGHT INTO NORTHERN DRIVE, RIGHT IN NGEZI ROAD, LEFT INTO NYALA, RIGHT	RELAND STREET, RIGHT INTO MOSS STREET RI TO PHOENIX HIGHWAY, RIGHT INTO INDUSTRIA INTO BHEJANE ROAD AND PROCEED TO THE R	AL PARK ROAD, INTO NTUZUMA ACCESS ROAD,
12.9		00048174 - KWA-MASHU TO KWA-MASHL		
	ROAD, LEFT INT PHEPHELO ROA	FO SIKHINDI ROAD, LEFT INTO GIYA ROA AD, RIGHT INTO MQHINO ROAD, RIGHT I D, INTO SIGWEGWE ROAD, INTO UMSUI	K (UMSUNDUZI ROAD) INTO AMANZIMTOTI ROAI AD, RIGHT INTO NTO THABATHA ROAD, RIGHT INTO SIKHINDI R NDUZI ROAD TO KWA-MASHU TAXI RANK (UMSU	OAD AND BACK TO ISIHLABELELO ROAD, VIA



transport Department: Transport Province of KwaZulu-Natal



**REGION: ALL** 

12.10 2206UW2206UW00048175 - CROSSROADS TO KWA-MASHU

FROM CROSSROADS TAXI RANK TO C & D VIA MALANDELA ROAD, INTO UBUBANE ROAD, RIGHT INTO SIGWEGWE ROAD, LEFT INTO INGOME ROAD, RIGHT INTO AMANZIMTOTI ROAD, RIGHT INTO ISIPINGO ROAD AND RETURN BACK ALONG THE SAME ROUTE.

FROM CROSSROADS TAXI RANK TO KWA-MASHU STATION VIA MALANDELA ROAD, RIGHT INTO NTOMBELA ROAD, RIGHT INTO ZULU ROAD, LEFT INTO LUTHULI ROAD, RIGHT INTO NDLONDLO ROAD, RIGHT INTO HLOBANI ROAD, LEFT INTO BHEJANE ROAD INTO KWA-MASHU TAXI RANK (MALANDELA ROAD) AND RETURN ALONG THE SAME ROUTE.

		<b>transport</b> Department: Transport Province of KwaZulu-Natal		GAZETTE LGKZNG22-2019-AUG REGION: ALL
1)	Application Nun	nber: APP0115361	2)	Gazette Number: LGKZNG22-2019-AUG
3)	Applicant: GJ Pl ID NO. 53010455 Association: PC		4)	Applicant Address: P.O BOX 21294 WASBANK 2920
5)	Existing Licence ID NO. NOT APF	9 Holder: NOT APPLICABLE LICABLE	6)	Existing Licence Holder Address: NOT APPLICABLE
7)	Type of applicat	ion: NEW OPERATING LICENCE	8)	Operating Licence Number: LKNKZN0112929
9)	Vehicle Type: M	INIBUS TAXI	10)	1 X 9-16 (SEATED) + 0 (STANDING)
11)	Region: UMZIN	ΆΤΗΙ		
	ALTERNATIVE 1 FROM: POMEROY TAXI RANK (SHEPSTONE STREET) TURN RIGHT INTO R33 POMEROY FOLLOW R33 TO HELPMEKAAR, FOLLOW R33 TO WILSON STREET, (R68), FROM KARL LANDMAN STREET FOLLOW R68, FROM R68 TURN RIGHT INTO R621, FOLLOW R621 TO HATTINGSPRUIT, FROM HATTINGSPRUIT FOLLOW R621 TO DANNHAUSER, FROM DANNHAUSER FOLLOW R68, TROM R68 TURN RIGHT INTO R621, FOLLOW R621 TO HATTINGSPRUIT, FROM HATTINGSPRUIT FOLLOW R621 TO DANNHAUSER, FROM DANNHAUSER FOLLOW R63 TO VILLOW R34 TO COMELIA (R103), FOLLOW R103 TO VILLERS, FROM VILLERS TURN RIGHT ONTO N3, FOLLOW N34 TO MEMEL, FOLLOW R34 TO VREDE, FOLLOW R34 TO COMELIA (R103), FOLLOW R103 TO VILLERS, FROM VILLERS TURN RIGHT ONTO N3, FOLLOW N3 TO HEIDELBURG, FOLLOW N3 TO JOHANNESBURG, FROM N31 URN LEFT ONTO M2, FROM M2 OFF- RAMP ONTO SIEMERT ROAD (M31), FROM SIMERT ROAD (M31) FOLLOW INTO END STREET, FROM END STREET OFF RAMP ONTO ANDERSON STREET, FROM ANDERSON STREET TO NUGGET STREET, FROM NUGGET STREET TURN LEFT INTO COMMISSIONER STREET (M24), FROM COMMISSIONER STREET TURN RIGHT INTO RISSIK STREET (M9), FROM RISSIK STREET (M9) TURN RIGHT INTO DEVILLERS STREET, FROM DANNADERERS TURN LEFT INTO NOORD STREET JOHANNESBURG RAILWAY STATION TAXI RANK. RETURN. POMEROY TO JOHANNESBURG. ALTERNATIVE2 FROM POMEROY TAXI RANK (SHEPSTONE STREET) TURN RIGHT INTO R33 POMEROY, FOLLOW R33 TO HELPMEKAAR, FOLLOW R33 TO WILSON STREET, DUNDEE, FROM WILSON STREET TURN LEFT INTO VICTORIA STREET (M68), FROM VICTORIA STREET TURN RIGHT INTO KARL LANDMAN STREET (R68), FROM KARL LANDMAN STREET TURN LEFT INTO VICTORIA STREET (F68), FROM VICTORIA STREET TURN RIGHT INTO KARL LANDMAN STREET (R68), FROM KARL LANDMAN STREET FOLLOW R68, FROM R68 TURN RIGHT INTO R621 FOLLOW R621 TO HATTINGSPRUIT, FROM HATTINGSPRUIT FOLLOW R621 TO DANNHAUSER, FOLLOW R68, FROM R68 TURN RIGHT INTO R621 FOLLOW R621 TO HATTINGSPRUIT, FROM HATTINGSPRUIT FOLLOW R621 TO DANNHAUSER, FOLLOW R68, FROM R68 TURN RIGHT INTO R621 FOLLOW R621 TO HATTINGSPRUIT, FROM HATTINGSPRUIT FOLLOW R621 TO ANN RIGHT INTO DAN PIENAAR STREET (F643), FROM DAN PIENAAR			
12.2	OFF RAMP ONTO 2001BC2001BC0	AT HEILDELBURG TURN RIGHT ONTO NJ JOHAN D SIEMERT ROAD (M31), FROM SIEMERT ROAD ( 0053078 - POMEROY TO TUGELA FERRY.	(M31) FOLLOW INTO	N3 TO JOHANNESBURG, FROM N3 TURN LEFT ONTO M2, FROM M2 END STREET
	FROM POWERO	A TAME OUR DOTONE OTDERTS TUDNE FET ONTO		O THOSE & FEDRY TAYL DANK OFF. LOAD & LOAD AND DETUDN
12.3	2001BC2207BP1		R33 FOLLOW R33 T	O TUGELA FERRY TAXI RANK OFF- LOAD & LOAD AND RETURN
12.3	FROM POMERO	0053084 - POMEROY TO DUNDEE Y TAXI RANK (SHEPSTONE STREET) TURN LEFT STREET (R68) TURN RIGHT INTO VICTORIA STRE	ONTO R33 FOLLOW	O TUGELA FERRY TAXI RANK OFF- LOAD & LOAD AND RETURN R33 TO HELPMEKAAR, FOLLOW R33 TO WILSON STREET, DUNDEE, TORIA STREET (R68) TURN LEFT INTO TAXI RANK OFF LOCAL AND

		<b>transport</b> Department: Transport <b>Province of KwaZulu-Natal</b>		GAZETTE LGKZNG22-2019-AUG REGION: ALL
1) 3)	Applicant: ME S ID NO. 71031053		2) 4)	Gazette Number: LGKZNG22-2019-AUG Applicant Address: E351 DALMEY NTUZUMA KWAZULU NATAL
5)	Existing Licence ID NO. NOT APP	B Holder: NOT APPLICABLE	6)	4359 Existing Licence Holder Address: NOT APPLICABLE
7) 9) 11)	Vehicle Type: Mi Region: GREAT	ER NORTH	8) 10)	<b>Operating Licence Number:</b> NOTAVAILABLE 1 X 15 (SEATED) + 0 (STANDING)
12.1	FROM SOLDIER' HIGHWAY (M25) ALONG ANY OF	LEFT INTO NTUZUMA ACCESS ROAD ALONG NTU THE INNER CIRLE ROUTES WITHIN NTUZUMA.	JZUMA ACCESS ROA	INTO UMGENI ROAD INTO NORTH COAST ROAD INTO KWAMASHU AD RIGHT INTO ITHENDELE DRIVE AND PROCEED TO NTUZUMA
	NORTH COAST F FROM SOLDIER' TAXI RANK RIGH	ROAD INTO KWAMASHU HIGHWAY (M25) AND PRO S WAY TAXI RANK RIGHT INTO FIELD STREET LE	DCEED TO THE END FT INTO LEOPOLD S REET INTO CANON	TREET INTO CANONGATE ROAD OR FROM CENTENARY ROAD SATE ROAD INTO THE WESTERN FREEWAY (18) INTO THE N2 LEFT
12.2	2206MY21004R0 FROM ITHENDEI RIGHT INTO KW	0049295 - NTUZUMA TO DURBAN LE DRIVE TAXI RANK NEAR KWANOZAZA SHOPPI AMASHU HIGHWAY (M25) INTO NORTH COAST RC	NG CENTRE ALONG DAD INTO UMGENI R	ANY OF ROUTES (S)1 TO 4 ABOVE INTO NTUZUMA ACESS ROAD OAD (PROCEED TO SOLDIER'S WAY AND TO SOLDIER'S WAY TAXI ENARY ROAD AND PROCEED TO CENTENARY ROAD TAXI RANK.
	ROUTES 1 TO 4 A	ABOVE INTO KWAMASHU HIGHWAY(M25) RIGHT I ROAD AND PROCEED TO THE END POINTS AS IN	NTO THE N2 LEFT IN 1.1 ABOVE.	ANY OF THE INNER CIRCLE ROUTES WITHIN NTUZUMA AS PER NTO INANDA ROAD (M21) INTO SEA COW LAKE ROAD RIGHT INTO O THE N2 LEFT INTO INANDA ROAD (M21) OFF RAMP LEFT INTO
	UMGENI ROAD ( FROM THE STAF DUTCH ROAD (L	M19) ALONG UMGENI ROAD AND PROCEED TO T RTING POINT IN 1.1 ABOVE INTO KWAMASHU HIGI	THE END POINTS AS	
	RIGHT INTO BRI SOLDIER'S WAY	CKHILL ROAD INTO POINT ROAD RIGHT INTO BAY	Y TERRACÉ RIGHT II STREET AND PROCI	ORTH COAST ROAD INTO UMGENI ROAD LEFT INTO ARGYLE ROAD NTO STANGER STREET LEFT INTO ORDNANCE ROAD LEFT INTO EED TO SOLDIER'S WAY TAXI RANK OR INTO LEOPOLD STREET IARY ROAD TAXI RANK.
12.3	FROM THE STAF NTUZUMA TOWN N2 ALONG THE I LEFT INTO MOO AND	NSHIP ALONG ITHENDELE DRIVE LEFT INTO NTU: V2 LEFT INTO INANDA ROAD (M21) OFF RAMP RIC DIE STREET RIGHT INTO HILL STREET AND PROC	ZUMA ACCEDD ROA GHT INTO UMGENI R CEED TO THE END P	ENTRE ALONG ANY OF THE INNER CIRCLE ROUTES1 TO 4 WITHIN D RIGHT INTO KWAMASHU HIGHWAY (M25) TURN RIGHT INTO THE OAD (M19) INTO ST JOHNS AVENUE RIGHT INTO OLD MAIN ROAD OINT ON HILL STREET. INTO THE M2 ALONG THE N2 INTO THE N3 INTO THE M13 RIGHT
	INTO OLD MAIN AND FROM THE STAF VOLEK ROAD LE ESCOM ROAD R LEFT INTO MALC	ROAD RIGHT INTO MOODIE STREET RIGHT INTO RTING POINT ABOVE ALONG THE ROUTES INDICA FT INTO SHEPSTONE ROAD LEFT INTO REGENT IGHT INTO OLD MAIN ROAD RIGHT INTO TRAFFO	HILL STREET AND F ATED ABOVE RIGHT STREET RIGHT INT( ORD ROAD LEFT INT( ALEXANDER ROAD	
12.4	FROM THE STAF WITHIN NTUZUN HIGHWAY RIGHT RIGHT INTO LIGI AND PROCEED	/IA TOWNSHIP ALONG ITHENDELE DRIVE LÉFT IN F INTO INTO M41 LEFT INTO UMHLANGA ROCKS E HT HOUSE ROAD LEFT INTO AN ON RAMP TO THI	NTO NTUZUMA ACCE DRIVE INTO LIGHTHO E M4 RIGHT INTO AR	PPING CENTRE ALONG ANY OF THE INNER CIRCLE ROUTESI TO 4 SS ROAD INTO INDUSTRIAL PARK ROAD LEFT INTO PHOENIX DUSE ROAD LEFT INTO TANAGER WAY RIGHT INTO LAGOON DRIVE GYLE ROAD LEFT INTO UMGENI ROAD LEFT INTO UMGENI ROAD TIVE ROUTE ALONG THE 1025 LEFT INTO THE 12 RIGHT INTO THE
12.5	FROM THE STAF WITHIN NTUZUM LEFT INTO R102	A TOWNSHIP ALONG ITHENDELE DRIVE LEFT IN	TO NTUZUMA ACCE	DPPING CENTRE ALONG ANY OF THE INNER CIRCLE ROUTES SS ROAD RIGHT INTO KWAMASHU HIGHWAY (185) ALONG THE M25 WICK STREET LEFT INTO IRELAND STREET AND PROCEED TO AN
	PROCEED TO VE			PARK ROAD LEFT INTO PHOENIX HIGHWAY LEFT INTO R02 AND
L				

		<b>transport</b> Department: Transport Province of KwaZulu-Natal	GAZETTE LGKZNG22-2019-AUG REGION: ALL
12.6	2206MY220B8S0	0201401 - NTUZUMA TO BRIDGE CITY	
			ANK NEAR ENGINE GARAGE ALONG NTUZUMA INNER CIRCLE AND NTUZUMA ACCESS BRIDGE CITY BOULEYARD TURN RIGHT TO IQOLA ROAD STRAIGHT UP TO BRIDGE CITY
	RIGHT IMVUMI C	RESCENT TURN RIGHT AT THE ROBOT TO	EFT UFUDU,TURN RIGHT TO NOGWAJA STREET TURN LEFT IBULULU AVENUE TURN SHEJANE STREET , TURN RIGHT INGWE LANE, TURN RIGHT INGWE LANE, TURN RIGHT O BRIDGE CITY PARKING TURN RIGHT INKUNZANA ROAD TURN RIGHT INDLANZI LANE PICK
12.7	2206S92206MY0	0049300 - KWAMASHU TO NTUZUMA	
		CIRCLE ROUTES WITHIN NTUZUMA AND TO	INTO BHEJANE ROAD, LEFT INTO NYALA ROAD, INTO ITHENDELE DRIVE AND PROCEED HE RANK ON ITHENDELE DRIVE NEAR BHEKUZULU DRIVE.
	FROM KWAMASI DRIVE, RIGHT IN INNER CIRCLE F	HU MAIN TAXI RANK ON MALANDELA ROAD, ITO IBHUCU DRIVE, RIGHT INTO UMBHALAN ROUTES WITHIN NTUZUMA TAKE-OUT AND T	INTO BHEJANE ROAD, LEFT INTO NYALA ROAD, INTO UNDIYAZANA GROVE, INTO INGCEBO E, RIGHT INTO IHOBHE AVENUE, LEFT INTO ITHENDELE DRIVE AND PROCEED TO THE O THE END POINT ON ITHENDELE DRIVE NEAR BHEKUZULU DROVE.
	FROM BESTER'S ROUTE(S) 1 TO 4		ROAD, RIGHT INTO ITHENDELE DRIVE AND PROCEED TO ANY OF THE INNER CIRCLE DELE DRIVE AND BHEKUZULU DRIVE TAXI RANK.
	FROM KWAMASI ROAD, RIGHT IN	HU CROSSROADS TAXI RANK, LEFT INTO M	ALANDELA ROAD, LEFT INTO KWAMASHU HIGHWAY (125), LEFT INTO NTUZUMA ACCESS IY OF THE INNER CIRCLE ROUTE(S)1 TO 4 ABOVE, UNTIL THE END POINT ON ITHENDELE

	transport Department: Transport Province of KwaZulu-Natal		GAZETTE LGKZNG22-2019-AUG REGION: ALL
1)	Application Number: APP0115370	2)	Gazette Number: LGKZNG22-2019-AUG
3)	Applicant: MB PHUNGULA ID NO. 4704155225082 Association: PINETOWN LONG DISTANCE TAXI ASSOCIATION	4)	Applicant Address: PO BOX22004 PINETOWN 3600
5)	Existing Licence Holder: NOT APPLICABLE ID NO. NOT APPLICABLE	6)	Existing Licence Holder Address: NOT APPLICABLE
7)	Type of application: NEW OPERATING LICENCE	8)	Operating Licence Number: LKNKZN0153408
9)	) Vehicle Type: MINIBUS TAXI		1 X 9-16 (SEATED) + 0 (STANDING)
11)	Region: DURBAN WEST		
12.1	2206RK2100D510047459 - PINETOWN TO MATATIELE		
	FROM HILL STREET TAXI RANK TO MATATIELE, SAME ROUTE AS UMZIMKULU, TURN LEFT M3, N3 THEN CLYDALE, BISSA, KWAMAGELELA KOKSTAD, JOIN N2 STRAIGHT TO MATATIELE AND RETURN EMPTY.		
12.2	2206RK2206A010047465 - PINETOWN TO RICHMOND NU		
	FROM HILL STREET TAXI RANK TO RICHMOND, JOIN ANDERSON ROAD, TURN LEFT TO OLD MAIN ROAD, RIGHT M3 ARTHUR HOPEWELL HIGHWAY, JOINING VIA CATO RIDGE, BACK TO N3 CAMPERDOWN OFF RAMP TO UMLAAS ROAD, TURN LEFT, JOIN THORNVILLE ROAD, TURN LEFT TO ROUTE F66 STRAIGHT INTO RICHMOND TAXI RANK AND RETURN EMPTY.		

		<b>transport</b> Department: Transport Province of KwaZulu-Natal		GAZETTE LGKZNG22-2019-AUG REGION: ALL
1)	Application Nun	nber: APP0115372	2)	Gazette Number: LGKZNG22-2019-AUG
- /	Applicant: MB P ID NO. 47041552 Association: CL		4)	Applicant Address: 5 NIGELLA PLACE PINETOWN 3610
	Existing Licence ID NO. NOT APP	e Holder: NOT APPLICABLE PLICABLE	6)	Existing Licence Holder Address: NOT APPLICABLE
7)	Type of applicat	ion: NEW OPERATING LICENCE	8)	Operating Licence Number: NOTAVAILABLE
	Vehicle Type: M	INIBUS	10)	1 X 15 (SEATED) + 0 (STANDING)
11)	Region: DURBA	NWEST		
12.1	21004R2206P900	0048120 - CLERMONT TO WESTMEAD		
	TURN RIGHT INT TRAFFORD ROA	TO LAUGHT STREET, TURN LEFT INTO GLENUGIE ROAD,	TURN LEFT	DIN SHEPSTONE ROAD, TURN RIGHT INTO CROMPTON STREET, INTO OLD MAIN ROAD, JOIN RICHMOND ROAD, TURN RIGHT INTO O A DESIGNATED TAXI STOP AND RETURN ALONG THE SAME
	STREET, TURN F	RIGHT INTO LAUTH STREET, TURN LEFT INTO GLENUGIE	ROAD, TUP	ROAD JOIN SHEPSTONE ROAD, TURN RIGHT INTO CROMPTON RN RIGHT INTO OLD MAIN ROAD JOIN RICHMOND ROAD, TURN TAXI STOP AND RETURN TO CLERMONT TAXI RANK ALONG THE
	TURN RIGHT INT ALEXANDER RO ROAD TO A DES	TO LAUTH STREET, TURN LEFT INTO GLENUGIE ROAD TU AD, TURN LEFT TO MALCOLM ROAD, TURN RIGHT INTO ( IGNATED TAXI STOP AND RETURN ALONG THE SAME RC	JRN RIGHT	ROAD SHEPSTONE ROAD, TURN RIGHT INTO CROMPTON STREET, INTO OLD MAIN ROAD JOIN RICHMOND ROAD, TURN RIGHT INTO IAD, TURN RIGHT INTO CLARK ROAD, TURN LEFT INTO ALEXANDER ERMONT TAXI RANK.
12.2	GENERAL COND 1).PASSENGERS 2) ON THE INBO AVENUE TAXI R. 3) ON THE TRIP 4) ENTRY OR RA MUST BE SUPPL 5) WITHOUT HAN 2000, THE PICKII 6) AT RANKS, WI RANK. EXCESS 7)RANK PERMIT AND CITIES AND 8) THE ALLOCAT GOOD FAITH AN CONFLICT DUE ERROR.IN SUCH 9) THE VEHICLE	UND TRIP TO DURBAN, NO PASSENGERS MAY BE PICKEI ANK NO231 TO MOLWENI WYEBANK, NO PASSENGERS MAY BE SET INKING ON PRIVATE PROPERTY IS NOT PERMITTED WITH LED TO THE BOARD. VING ENTERED INTO AN AGREEMENT WITH OTHER OPEF NG UP OR SETTING OF PASSENGERS ON SUCH AGREEM VEHICLES MUST HOLD ELSEWHERE. S OR LETTERS OF AUTHORITY MUST BE PRODUCED IN F O IN PARTICULAR INTER-PROVINCIAL DESTINATIONS. TON OF ANY ROUTE OR PORTION OF ROUTE IS SUBJECT ID THAT SUCH ROUTE WILL BE INVALID SHOULD IT TRAN TO IT HAVING BEEN APPROVED BASED ON INCORRECT (I INSTANCE THE OPERATING LICENCE MUST BE COVERED BY MOTOR VEHICLE INSURANCE AS	D UPEN RO DOWN UNT HOUT THE V RATORS ON IENT MUST THAT CAN E RESPECT O F TO THE CA SPIRE THA SPIRE THA DOR FALSE II IED TO THE	WRITTEN PERMISSION OF THE LANDLORD, A COPY OF WHICH I A COMMON ROUTE, AS CONTEMPLATED BY SECTION88(2) OF ACT BE SUPPLIED TO THE BOARD. 3E ACCOMADATED IN THE DEMARCATED AREA MAY OCCUPY THE F ALL RANKS IN MUNICIPAL AREAS, IN PARTICULAR MAJOR TOWNS ONDITION THAT IT HAS BEEN APPROVED AND ALLOCATED IN T THE ROUTE OR PORTION THERE OF WILL, OR HAS CAUSED NFORMATION SUPPLIED TO THE BOARD OR AS RESULT OF AN BOARD FOR CORRECTION.
12.3	21004R2206RK0	0048118 - CLERMONT TO DURBAN		
	ROAD, TURN RIG ALIWAL STREET UNIVERSITY AVI	GHT INTO M13 JOIN N3, WESTERN FREE WAY, TURN RIGH , TURN LEFT INTO PINE STREET, TURN RIGHT INTO RUS	HT INTO GR SELL STREI E AND RETU	ROAD, TURN LEFT INTO OTTO VOLEK ROAD JOIN STAPLETON EY STREET, TURN LEFT INTO WEST STREET, TURN LEFT INTO ET, TURN LEFT INTO LEOPOLD STREET, JOIN MARKET STREET, JRN WITH WARWICK AVENUE, TURN LEFT INTO CANNONGATE
12.4	21004R2206RK0	0048119 - CLERMONT TO PINETOWN		
				ROAD JOIN SHEPSTONE ROAD, TURN RIGHT INTO CROMPTON OODIE STREET, TURN RIGHT INTO HILL STREET INTO HILL STREET
	RETURN			
	FROM HILL STRI STREET, TURN I RANK.	EET TURN LEFT INTO MOODIE STREET JOIN GLENUGIE F LEFT INTO SHEPSTONE ROAD JOIN POSSELT ROAD JOIN	ROAD, TURN I CLERMON	NRIGHT INTO LAUTH STREET, TURN LEFT INTO CROMPTON T ROAD TURN RIGHT INTO NORTH ROAD TO CLERMONT TAXI
12.5	2206LS2206P900	0050254 - DURBAN TO WESTVILLE PRISON		
	RAMP TO SPINE	ROAD ALONG SPINE ROAD, RIGHT INTO SPINE ROAD EX E ROAD, TURN TO N3, JOIN WESTERN FREE WAY, TURN	T. LEADING	DIGATE ROAD, INTO WESTERN FREEWAY (8) LEFT INTO OFF- 6 TO THE WESTVILLE PRISON. FROM WESTVILLE PRISON TURN JARKET STREET, UNIVERSITY AVENUE TURN RIGHT TO RANK
12.6	2206LS2206RK00	0050252 - DURBAN TO PINETOWN		
				TO JOIN UNDERWOOD ROAD TURN INTO CAVERSHAME TURN TAXI RANK AND RETURN ALONG THE SAME ROUTE IN REVERSE
12.7	2206PB21004R00	0048115 - CLERMONT TO DURBAN		
	M13 JOIN N3, WE INTO PINE STRE RANK NO. 231 W	ESTERN FREE WAY TURN RIGHT INTO GREY STREET TUI ET, TURN RIGHT INTO RUSSEL STREET, TURN LEFT INTO	RN LEFT IN <sup>.</sup> D LEOPOLD	D OTTO VOLEK ROAD JOIN STAPLETON ROAD, TURN RIGHT INTO TO WEST STREET TURN LEFT INTO ALIWAL STREET TURN LEFT I, JOIN MARKET STREET, UNIVERSITY AVENUE TURN RIGHT INTO T INTO CANNONGATE ROAD INTO 10 OFF RAMP AND USE SAME

		transport	GAZETTE
22		Department:	LGKZNG22-2019-AUG
	AUGULTURE SAUT	Transport <b>Province of KwaZulu-Natal</b>	REGION: ALL
12.8	2206PB2206R40	0048117 - CLERMONT TO WESTMEAD	
	FROM CLERMOI TURN RIGHT IN' TRAFFORD ROA ROUTE TO CLEF CLERMONT RO/ LEFT INTO GLEF MONZA ROAD T WESTMEAD/BAI TURN RIGHT IN' JOIN RICHMONU	NT TAXI RANK TURN RIGHT INTO CLERMO TO LAUGHT STREET TURN LEFT INTO GLE D JOIN GOODWOOD ROAD, TURN LEFT II RMONT TAXI RANK. (II)CLERMONT TO WE D JOIN POSSELT ROAD JOIN SHEPSTON VUGIE ROAD TURN RIGHT INTO OLD MAIN O A DESIGNATED TAXI STOP AND RETUR (ERY AND RETURN FROM CLERMONT TAX FO CROMPTON STREET TURN RIGHT INTO D ROAD TURN RIGHT INTO ALEXANDER R	INT ROAD JOIN POSSELT ROAD SHEPSTONE ROAD, TURN RIGHT INTO CROMPTON STREET SUNGIE ROAD, TURN LEFT INTO OLD MAIN ROAD, JOIN RICHMOND ROAD, TURN RIGHT INTO TO MAHOGANY ROAD A TO A DESIGNATED TAXI STOP AND RETURN ALONG THE SAME STMEAD/ METROFILE AND RETURN FROM CLERMONT TAXI RANK TURN RIGHT INTO E ROAD TURN RIGHT INTO CROMPTON STREET TURN RIGHT INTO LAUGHT STREET TURN I ROAD JOIN RICHMOND ROAD TURN RIGHT INTO TRAFFORD ROAD JOIN HILLCLIMB ROAD TO N TO CLERMONT TAXI RANK ALONG THE SAME ROUTE. (III) CLERMONT TO XI RANK TURN RIGHT INTO CLERMONT ROAD JOIN POSSELT ROAD JOIN SHEPSTONE ROAD D LAUGHT STREET TURN LEFT INTO GLENUGIE ROAD TURN RIGHT INTO OLD MAIN ROAD DO AD TURN LEFT TO MALCOLM ROAD TURN RIGHT INTO CIRCUIT ROAD TURN RIGHT INTO OBAD TURN LEFT TO MALCOLM ROAD TURN RIGHT INTO CLERMONT TAXI RANK.
12.9	2206PB2206RK0	0048116 - CLERMONT TO PINETOWN	
	STREET, TURN RANK AND RETI INTO CROMPTC NORTH TO CLEI	RIGHT INTO UNION LANE, TURN LEFT INT JRN WITH HILL STREET TURN LEFT INTO N STREET, TURN LEFT INTO SHEPSTONE RMONT TAXI RANK.	ONT ROAD JOIN POSSELT ROAD JOIN SHEPSTONE ROAD, TURN RIGHT INTO CROMPTON O GLENUGIE ROAD JOIN MOODIE, TURN RIGHT INTO HILL STREET INTO HILL STREET TAXI MOODIE STREET JOIN GLENUGIE ROAD TURN RIGHT INTO LAUGHT STREET, TURN LEFT ROAD JOIN POLSSELT ROAD CLERMONT ROAD JOIN CLERMONT ROAD TURN RIGHT INTO
12.10	2206PC21004R0	0048108 - KWADABEKA TO DURBAN	
	JOINING OTTO TURN LEFT INTO INTO LEOPOLD	/OLEK ROAD, JOIN STAPLETON ROAD, JC ) WEST STREET, TURN LEFT INTO ALIWA STREET, TO CITY MARKET, UNIVERSITY A LEFT INTO CANNONGATE ROAD ALONG N	URN LEFT INTO NORTH ROAD, TURN RIGHT INTORD AVENUE JOIN DINKELMAN ROAD, IN M13, JOIN N3 TURN RIGHT INTO WESTERN FREEWAY, TURN RIGHT INTO GREY STREET L STREET, TURN LEFT INTO PINE STREET, TURN RIGHT INTO RUSSEL STREET, TURN LEFT IVENUE TURN RIGHT INTO RANK NO231 WARWICK AVENUE AND RETURN WITH WARWICK 8 OFF RAMP AND USING THE SAME ROUTE IN THE OPPOSITE DIRECTION AND PROCEED TO
12.11	2206PC21004R0	0048109 - KWADABEKA A TO DURBAN	
	JOINING OTTO TURN LEFT INTO INTO LEOPOLD	/OLEK ROAD, JOIN STAPLETON ROAD, JC O WEST STREET, TURN LEFT INTO ALIWA STREET, TO CITY MARKET, UNIVERSITY A LEFT INTO CANNONGATE ROAD ALONG N	URN LEFT INTO NORTH ROAD, TURN RIGHT INTO/RD AVENUE JOIN DINKELMAN ROAD, IN M13, JOIN N3 TURN RIGHT INTO WESTERN FREEWAY, TURN RIGHT INTO GREY STREET L STREET, TURN LEFT INTO PINE STREET, TURN RIGHT INTO RUSSEL STREET, TURN LEFT IVENUE TURN RIGHT INTO RANK NO231 WARWICK AVENUE AND RETURN WITH WARWICK 3 OFF RAMP AND USING THE SAME ROUTE IN THE OPPOSITE DIRECTION AND PROCEED TO
12.12	2206PC21004R0	0048111 - KWADABEKA D TO DURBAN	
	ROAD, JOIN OT INTO WEST STR STREET TURN F	FO VOLEK ROAD JOIN STAPLETON ROAD, REET TURN LEFT INTO ALIWAL STREET TL RIGHT INTO CITY MARKET UNIVERSITY AV LEFT INTO CANNONGATE ROAD ALONG N	A CLINIC TURN RIGHT INTO NORTH ROAD TURN RIGHT INTO 3RD AVENUE JOIN DINKELMAN TURN LEFT TO M13 JOIN WESTERN FREE WAY, TURN RIGHT INTO GREY STREET TURN LEFT IRN LEFT INTO PINE STREET, TURN RIGHT INTO RUSSEL STREET TURN LEFT INTO LEOPOLD 'ENUE TURN RIGHT INTO RANK NO231 WARWICK AVENUE AND RETURN WITH WARWICK 3 OFF RAMP AND USING THE SAME ROUTE IN THE OPPOSITE DIRECTION AND PROCEED TO
12.13	2206PC21004R0	0048112 - KWADABEKA KK HOSTEL TO DL	RBAN
	ROAD TURN RIC LEFT INTO ALIW MARKET, UNIVE	GHT INTO M13 JOIN N3 TURN RIGHT INTO /AY STREET TURN LEFT INTO PINE STREE RSITY AVENUE TURN RIGHT INTO RANK I	N RIGHT INTO12TH STREET JOIN DINKELMAN ROAD OTTO VOLEK ROAD JOIN STAPLETON WESTERN FREEWAY, TURN RIGHT INTO GREY STREET TURN LEFT INTO WEST STREET TURN ET, TURN RIGHT INTO RUSSEL STREET, TURN LEFT INTO LEOPOLIS STREET, TO CITY NO231/ WARWICK AVENUE AND RETURN AND RETURN WITH WARWICK AVENUE TURNING D USING THE SAME ROUTE PROCEEDING TO KK HOSTEL TAXI RANK.
12.14	2206PC2206LS0	0050241 - KWADABEKA D TO DURBAN	
	ROAD, JOIN OT LEFT INTO WES LEOPOLD STRE WARWICK AVEN	FO VOLEK ROAD, JOIN STAPLETON ROAD T STREET, TURN LEFT INTO ALIWAL STRE ET, TURN RIGHT INTO CITY MARKET, UNI'	CLINIC TURN RIGHT INTO NORTH ROAD, TURN RIGHT INTO\$RD AVENUE, JOIN DINKLEMAN , TURN LEFT TO M13, JOIN N3, WESTERN FREE WAY, TURN RIGHT INTO GREY STREET, TURN EET, TURN LEFT INTO PINE STREET, TURN RIGHT INTO RUSSEL STREET, TURN LEFT INTO VERSITY AVENUE, TURN RIGHT INTO RANK NO231 WARWICK AVENUE AND RETURN WITH D ALONG N3 OFF RAMP AND USING THE SAME ROUTE IN THE OPPOSITE DIRECTION AND
12.15	2206PC2206LS0	0050243 - KK HOSTEL TO DURBAN	
	STAPLETON RO STREET, TURN TO CITY MARKE	AD, TURN RIGHT INTO M13 JOIN N3, TURN LEFT INTO AILWAL STREET, TURN LEFT IN T, UNIVERSITY AVENUE, TURN RIGHT INT	RN RIGHT INTO 12TH STREET JOIN DINKELMAN ROAD JOIN OTTO VOLEK ROAD, JOIN I RIGHT INTO WESTERN FREEWAY, TURN RIGHT INTO GREY STREET, TURN LEFT INTO WEST JTO PINE STREET, TURN RIGHT INTO RUSSEL STREET, TURN LEFT INTO LEOPOLD STREET, O RANK NO.231/ WARWICK AVENUE AND RETURN WITH WARWICK AVENUE TURNING LEFT NG THE SAME ROUTE PROCEEDING TO KK HOSTEL TAXI RANK.
12.16	2206PC2206R40	0048114 - KWADABEKA KK TO WESTMEAD	
	TURN LEFT INT RICHMOND ROA AND RETURN AI TURN RIGHT IN INTO LAUGHT S JOIN HILLCLIMB WESTMEAD / BA SHEPSTONE RC OLD MAIN ROAE RIGHT INTO CLA RANK.	D CROMPTON STREET TURN RIGHT INTO ND TURN RIGHT INTO TRAFFORD STREET LONG THE SAME ROUTE TO KK TAXI RAN TO 12TH STREET JOIN DINKELMAN ROAD TREET TURN LEFT INTO GLENUGIE ROAD ROAD TO MONZA ROAD TO A DESIGNATI XKERYFROM KK TAXI RANK TURN LEFT IN DAD TURN RIGHT INTO CROMPTON STREI D RICHMOND ROAD TURN RIGHT INTO AL RK ROAD TURN LEFT INTO ALEXANDER I	AN RIGHT INTO 12TH STREET, JOIN DINKELMAN ROAD TURN RIGHT INTO SHEPSTONE ROAD LAUTH STREET TURN LEFT INTO GLENUGIE ROAD TURN RIGHT INTO OLD MAIN ROAD, JOIN GOODWOOD ROAD TURN LEFT INTO MAHOGANY ROAD TO A DESIGNATED TAXI STOP K. (11) KK TO WESTMEAD / METROFILE FROM KK TAXI RANK TURN LEFT INTO NORTH ROAD TURN RIGHT INTO SHEPSTONE ROAD TURN RIGHT INTO CROMPTON STREET TURN RIGHT TURN RIGHT INTO OLD MAIN ROAD RICHMOND ROAD TURN RIGHT INTO TRAFFORD STREET TURN RIGHT INTO OLD MAIN ROAD RICHMOND ROAD TURN RIGHT INTO TRAFFORD STREET TO NORTH ROAD, TURN RIGHT SAME ROUTE TO KK TAXI RANK. (11) KK TO TO NORTH ROAD, TURN RIGHT INTO3RD AVENUE JOIN DINKELMAN ROAD TURN RIGHT INTO ET TURN RIGHT INTO LAUGHT ROAD, TURN LEFT INTO GLENUGIE ROAD, TURN RIGHT INTO EXANDE ROAD, TURN LEFT INTO MALCOM ROAD TURN RIGHT INTO CRCUIT ROAD ROAD TO A DESIGNATED TAXI STOP AND RETURN ALONG THE SAME ROUTE TO KK TAXI ROAD TO A DESIGNATED TAXI STOP AND RETURN ALONG THE SAME ROUTE TO KK TAXI
12.17	2206PC2206RK0	0048107 - KWADABEKA TO PINETOWN	
	TURN RIGHT IN JOINING MOODI STREET JOIN S	TO SHEPSTONE ROAD, TURN RIGHT INTO E STREET, TURN LEFT INTO HILL STREET TREET JOIN GLENUGIE ROAD TURN RIGH	URN LEFT INTO NORTH ROAD, TURN LEFT INTORD AVENUE, JOINING DINKELMAN ROAD, CROMPTON STREET, TURN RIGHT INTO UNION LANE, TURN LEFT INTO GLENUGIE ROAD , INTO HILL STREET TAXI RANK AND RETURN WITH HILL STREET, TURN LEFT INTO MOODIE T INTO LAUTH STREET, TURN LEFT INTO CROMPTON STREET, TURN LEFT INTO SHEPSTONE ITO NORTH ROAD, AND PROCEED TO KWA-DABEKA "A" TAXI RANK.

No. 2120 145

		transport		GAZETTE
02		Department:		LGKZNG22-2019-AUG
		Transport		EGR2NG22-2013-A0G
	SAME SAME	Province of KwaZulu-Nata	l	REGION: ALL
40.40				
12.18	2206PC2206RK0	0048110 - KWADABEKA TO PINETOWN		
	ROAD, TURN RIG JOIN MOODIE S JOIN GLENUGIE	GHT INTO SHEPSTONE ROAD, TURN R TREET, TURN RIGHT INTO HILL STREE ROAD, TURN RIGHT INTO LAUTH STRI	EKA CLINIC TURN RIGHT INTO NORTH ROAD, T IGHT CROMPTON STREET, TURN RIGHT INTO U T, INTO HILL TAXI RANK AND RETURN WITH HIL EET, TURN LEFT INTO CROMPTON STREET, TUF E LEFT INTO NORTH ROAD AND PROCEED TO K	L STREET, TURN LEFT INTO MOODIE STREET RN LEFT INTO SHEPTONE ROAD, TURN RIGHT
12.19	2206PC2206RK0	0048113 - KWADABEKA KK HOSTEL TO	PINETOWN	
	RIGHT INTO CRO STREET INTO HI LAUTH STREET	OMPTON STREET TURN RIGHT INTO U	NION LANE TURN LEFT INTO GLENUGIE ROAD J VITH HILL STREET TURN LEFT INTO MOODIE ST TURN LEFT INTO SHEPSTONE ROAD TURN RIG	AD TURN RIGHT INTO SHEPSTONE ROAD TURN IOIN MOODIE STREET TURN LEFT INTO HILL REET JOIN GLENUGIE ROAD TURN RIGHT INTO IHT INTO DUNKELMAN ROAD TURN RIGHT INTO
12.20	2206PC2206RK0	0050236 - KWADABEKA A TO PINETOW	/N	
	TURN RIGHT IN JOINING MOODI STREET JOIN GI	TO SHEPSTONE ROAD, TURN RIGHT IN E STREET, TURN LEFT INTO HILL STRE LENUGIE ROAD TURN RIGHT INTO LAU	L TURN LEFT INTO NORTH ROAD, TURN LEFT II ITO CROMPTON STREET, TURN RIGHT INTO UN EET, INTO HILL STREET TAXI RANK AND RETUR ITH STREET, TURN LEFT INTO CROMPTON STR ITH ROAD, AND PROCEED TO KWA-DABEKA A TA	ION LANE, TURN LEFT INTO GLENUGIE ROAD N WITH HILL STREET, TURN LEFT INTO MOODIE EET, TURN LEFT INTO SHEPSTONE ROAD TURN
12.21	2206PC2206RK0	0050238 - KWADABEKA D TO PINETOW	/N	
	ROAD, TURN RIG ROAD JOIN MOO STREET JOIN GI	GHT INTO SHEPSTONE ROAD, TURN R DDIE STREET, TURN RIGHT INTO HILL S LENUGIE ROAD, TURN RIGHT INTO LAU	IGHT INTO CROMPTON STREET, TURN RIGHT IN STREET, INTO HILL TAXI RANK AND RETURN WI	TH HILL STREET, TURN LEFT INTO MOODIE EET, TURN LEFT INTO SHEPSTONE ROAD, TURN
12.22	2206PC2206RK0	0050246 - KK HOSTEL TO PINETOWN		
	TURN RIGHT IN HILL STREET IN INTO LAUTH STR	TO CROMPTON STREET, TURN RIGHT I TO HILL STREET TAXI RANK AND RETU REET, TURN LEFT INTO CROMPTON ST	JRN WITH HILL STREET, TURN LEFT INTO MOOD	OAD, TURN RIGHT INTO SHEPSTONE ROAD, ROAD, JOIN MOODIE STREET, TURN LEFT INTO DIE STREET, JOIN GLENUGIE ROAD, TURN RIGHT IRN RIGHT INTO DINKELMAN ROAD, TURN RIGHT
12.23	2206PC2206RK0	0050247 - KK HOSTEL TO WESTMEAD		
	TURN LEFT INTO RICHMOND ROA	CROMPTON STREET, TURN RIGHT IN	ITO LAUTH STREET, TURN LEFT INTO GLENUGI EET, JOIN GOODWOOD ROAD, TURN LEFT INTO	AN ROAD, TURN RIGHT INTO SHEPSTONE ROAD, E ROAD, TURN RIGHT INTO OLD MAIN ROAD, MAHOGANY ROAD TO A DESIGNATED TAXI STOP
	ROAD, TURN RIG	GHT INTO SHEPSTONE ROAD, TURN R D, TURN RIGHT INTO OLD MAIN ROAD,	TURN RIGHT INTO 12TH STREET JOIN DINKELMA IGHT INTO CROMPTON STREET, TURN RIGHT IN RICHMOND ROAD, TURN RIGHT INTO TRAFFOF ONG THE SAME ROUTE TO KK TAXI RANK.	ITO LAUGHT STREET, TURN LEFT INTO
	ROAD, TURN RIG ROAD, TURN RIG INTO CIRCUIT R	GHT INTO SHEPSTONE ROAD, TURN R GHT INTO OLD MAIN ROAD, RICHMONE	O ROAD, TURN RIGHT INTO ALEXANDER ROAD,	NTO LAUGHT ROAD, TURN LEFT INTO GLENUGIE

		Cransport Department: Transport Province of KwaZulu-Natal		GAZETTE LGKZNG22-2019-AUG REGION: ALL
1)	Application Number	er: APP0115378	2)	Gazette Number: LGKZNG22-2019-AUG
3)	ID NO. 6709095447	INKOSI ZAKELE NALA 082 ISHELA-APPELSBOSCH TAXI OWNERS ASS.	4)	Applicant Address: GLENSIDE VILLAGE GLENSIDE DALTON 3247
5)	Existing Licence H ID NO. NOT APPLIC	IOIDER: NOT APPLICABLE CABLE	6)	Existing Licence Holder Address: NOT APPLICABLE
7)	Type of application	: NEW OPERATING LICENCE	8)	Operating Licence Number: LKNKZN0122475
9)	Vehicle Type: MINI	BUS TAXI	10)	1 X 9-16 (SEATED) + 0 (STANDING)
11)	Region: UMGUNGU	JNDLOVU	-	
12.2	ROUTE 1         INBOUND (FORWARD) FROM: (ORIGIN): BHAMSHELA (KPX0074)VIA: D160, MR25, P424, GREYTOWN, CHURCH, EAST, PIETERMARITZ TO (DESTINATION):         PIETERMARITZ STREET RANK NO.2 PATON TO GINMAN (KP0047).         OUTBOUND (RETURN) FROM (ORIGIN): PIETERMARITZ STREET RANK NO.2 - PATON TO GINMAN (KP0047) VIA: PIETERMARITZ, RITIEF, CHURCH, GREYTOWN, MR6, P424, MR25, D1620TO (DESTINATION): BHAMSHELA (KPX0074).         22068722068700047606 - BHAMSHELA TO PIETERMARITZBURG         INBOUND (FORWARD) FROM BHAMSHELA (KPX0074) TO PIETERMARITZ STREET RANK NO.2- PATON TO GINMAN (KP0047) ROUTE: D1620, MR25, P424,			
	MR6, BHAMBATHA (GREYTOWN), CHURCH, MASUKWANA(EAST), PIETERMARITZ OUTBOUND (RETURN) FROM. PIETERMARITZ STREET RANK NO.2 PATON TO GINMAN (KPC0047) TO BHAMSHELA (KPX0074)ROUTE: PIETERMARITZ, RETIEF, CHURCH, BHAMBATHA (GREYTOWN), MR9, P424, MR25, D1620.			N (KP0047) TO BHAMSHELA (KPX0074)ROUTE: PIETERMARITZ,
12.3	22068T22068T00047	7610 - BHAMSHELA TO WARTBURG		
	INBOUND FROM BH	AMSHELA (KPX0074)TO WARTBURG RANK NO.2- OFF R	DAD TO N	/R25 (KPX0053) ROUTE: D1620,MR25
	OUTBOUND FROM	WARTBURG RANK NO.2- OFF ROAD TO MR25 (KPX0053)		/ISHELA (KPX0074) ROUTE: MR25, D1620.
12.4	22068T22068T00047	7612 - BHAMSHELA TO DALTON		
	INBOUND FROM BH	AMSHELA (KPX0074) TO DALTON RANK NO2 (KPX0052)	D1620, N	IR25, P63, P156, P342.
	OUTBOUND FROM DALTON RANK NO2 (KPX0052) TO BHAMSHELA (KPX0074) ROUTE: 342, P156, P63, MR25, D1620.			
12.5	22068T22068T00047	7614 - BHAMSHELA TO GREYTOWN		
		HAMSHELA (KPX0074) TO GREYTOWN ROUTE: D1620, MI ESTINATION): BHAMSHELA ROUTE: (MR6), P159, P342, P1		P156, P342, P156, P342, P159, (MR6) OUTBOUND FROM (ORIGIN): MR25, D1620.
12.6	22068T1205GJ10047617 - BHAMSHELA TO JOHANNESBURG (VIA MOOIR RIVER) INBOUND: FROM BHAMSHELA (KPX0074) TO JOHANNESBURG ROUTE: D1620, MR6, BHAMBATHA (GREYTOWN), N3 OUTBOUND: FROM JOHANNESBURG TO BHAMSHELA (KPX0074) ROUTE: N3, BHAMBATHA (GREYTOWN), MR6, P424, MR25, D1620			

	<b>transport</b> Department: Transport Province of KwaZulu-Natal		GAZETTE LGKZNG22-2019-AUG REGION: ALL		
1)	Application Number: APP0115381	2)	Gazette Number: LGKZNG22-2019-AUG		
3)	Applicant: BJ KHUMALO ID NO. 7304045390084 Association: MTUBATUBA TAXI OWNERS L&L DISTANCE	<b>4)</b> E ASS.	Applicant Address: PO BOX 796 MTUBATUBA KWAZULU-NATAL		
5)	Existing Licence Holder: NOT APPLICABLE ID NO. NOT APPLICABLE	6)	3935 Existing Licence Holder Address: NOT APPLICABLE		
7)	Type of application: NEW OPERATING LICENCE	8)	Operating Licence Number: LGKZN0603000198		
9)	Vehicle Type: MINIBUS	10)	1 X 15 (SEATED) + 0 (STANDING)		
11)	Region: UMKHANYAKUDE				
12.1	2207TM22074410146169 - HLUHLUWE TO MTUBATUBA				
	ETHEMPELINI, KWAMTHOLO SCHOOL, NIJIKIJELA, MPUKANE,	GWABALANDA, DUTC	JBATUBA VIA MVUTSHINI ON ROAD <b>19</b> 56 VIA MVUTSHINI DEEP TANK H CHURCH, HLAZANE, THULASIBONE HIGH SCHOOL, MADANISHINI E MSIZI LP SCHOOL THEN JOIN ROAD 1235-1, GO STRAIGHT TO		
12.2	22074422077Z10146175 - 29. MTUBATUBA TAXI RANK TO MKH	UZE TAXI RANK.			
	FROM APPROVED TAXI RANK IN MTUBATUBA TO APPROVED -1 STRAIGHT TO N2 ROAD THEN TURN RIGHT ON THE ROAD F	TAXI RANK IN MKHUZ P234. PROCEED STRA	E TURN INTO JOHN ROSS HIGHWAY JOIN <b>2</b> 37 ROAD AND JOIN P235 IGHT TO MKHUZE TAXI RANK AND RETURN		
12.3	22074422074400146082 - BHEKUZULU TO MTUBATUBA				
	FROM APPROVED TAXI RANK IN BHEKUZULU TO APPROVED ROAD P235 - VIA KWANINELA MANYAMFU,THANDANANI STOF		TUBA, PASS ENKOSI THABETHE STORE, ESIBHAYI, TURN LEFT ON		
12.4	22074422074400146170 - MONZI TO MTUBATUBA		אסטור.		
	FROM APPROVED TAXI RANK MONZI ON ROAD P397 TO APPROVED TAXI RANK IN MTUBATUBA VIA EGALOFINI, ESILENGENI, EMBANGWENI, E ONE AND				
12.5	JOIN ROAD P237AND TURN LEFT VIA PINE CAM SAFCOL, 121 BATTALION, NORDAZE DIRECT AND RETURN. 22074422074400146171 - MTUBATUBA TO KWANGWANASE				
	FROM MTUBATUBA TAXI RANK STRAIGHT TO JOHN ROSS HIGHWAY JOIN 1237 ROAD AND JOIN P235 - 1 STRAIGHT TO N2 ROAD PROCEED STRAIGHT IN N2 ROAD THEN TURN RIGHT ON ROAD P522-1 VIA JOZINI PROCEED STRAIGHT ON N2 ROAD THEN TURN RIGHT ON ROAD P522-1 VIA BHAMBANANA, SIKHEMELELE, PHELANDABA DIRECT TO MANGUZI TAXI RANK AND RETURN.				
12.6	22074422074400146173 - MTUBATUBA TO MBAZWANA.				
	FROM MTUBATUBA TAXI RANK STRAIGHT TO JOHN ROSS HIGHWAY JOIN 1237 ROAD AND JOIN P 235-1 STRAIGHT TO N2 ROAD AND TURN RIGHT PROCEED STRAIGHT AND JOIN P453 VIA HLUHLUWE PROCEED TO JOIN ROAD 12-8 AND TURN LEFT THEN TURN RIGHT TO JOIN ROAD 1466-1 PROCEED STRAIGHT VIA LOWER MKHUZE AND PROCEED STRAIGHT TO 1466-2 ROAD PROCEED STRAIGHT TO MBAZWANE TAXI RANK AND RETURN.				
12.7	22074422074400146174 - NTAMU TO MTUBATUBA				
		FROM APPROVED TAXI RANK IN NTAMU STORE TO APPROVED TAXI RANK IN MTUBATUBA TAXI RANK VIA NKONYANA SCHOOL, MASANGO, KWANTULI ETHANDENI, EKWAKHENI SCHOOL AND TURN LEFT ON ROAD P235-1 THEN JOIN JOHN ROSS HIGHWAY DIRECT TO MTUBATUBA TAXI RANK AND RETURN.			
12.8	22074422074400146177 - PHAPHASI TO MTUBATUBA				
	FROM APPROVED TAXI RANK IN PHAPHASI TO APPROVED TA N2 ROAD AND JOIN ROAD P237 TURN LEFT ON RIVERVIEW RO JOHNROSS HIGHWAY AND GO STRAIGHT TO MTUBATUBA AN	OAD AND TURN RIGHT	IBA. FROM 1484 ROAD VIA MYAKAZA, NKOMBOSE, BHOBOZA, CROSS I TO JOIN INYATHI ROAD AND TURN RIGHT AGAIN TO JOIN		
12.9	22074422074400146178 - 31. FROM TAXI RANK IN BHEKAMANE	DLA TO TAXI RANK IN I	MTUBATUBA.		
	FROM APPROVED TAXI RANK IN BHEKAMANDLA TO APPROVI KWANQIMULANE, TURN RIGHT ON N2, VIA EMASUNDWINI, MA HEADING TO MTUBATUBA DIRECT TO MTUBATUBA TAXI RAN	NGENEHLATHINI, KW	BATUBA, PASS MDUNGANDLOVU, ZAMOKUHLE BAR, AMKHONO, GO STRAIGHT AND TURN LEFT TO JOIN ROAD F235/1,		
12.10	22074422074400146179 - 32. FROM TAXI RANK IN SHIKISHELA	TO MTUBATUBA TAXI	RANK.		
	FROM APPROVED TAXI RANK IN SHIKISHELA TO APPROVED KWAMADABULI, SPHONGO, TURN LEFT TO JOIN ROAD P235/1				
12.11	22074422074400146180 - 33. FROM APPROVED TAXI RANK IN I	MAZALA TO APPROVE	D TAXI RANK IN MTUBATUBA.		
			A, PASS MQELANE MARKET, JOIN ◙ ROAD, TURN RIGHT, PASS OAD ₱235/1 HEADING TO MTUBATUBA TAXI RANK AND RETURN.		
12.12	22074422074400146182 - 34. FROM APPROVED TAXI RANK IN (	OGENGELE TO APPRO	OVED TAXI RANK IN MTUBATUBA.		
			UBA, PASS ENKASENI, MDLETSHE, MGEZA, THANDANANI STORE, PROCEED STRAIGHT TO MTUBATUBA TAX RANK AND RETURN.		
12.13	22074I22074400147457 - ST LUCIA TO MTUBATUBA TAXI RANK	< compared by the second s			
	FROM APPROVED TAXI RANK IN ST LUCIA TO APPROVED TAX AND RETURN (NO INTERMIEDIATE PASSENGERS TO BE CON		3A GO STRAIGHT ON ROAD 237 STRAIGHT TO MTUBA TAXI RANK		
12.14	2207442207XJ10053397 - MTUBATUBA TO EMPANGENI.				
	3. FROM APPROVED TAXI RANK IN MTUBATUBA, TURN LEFT ON INYATHI ROAD, TURN LEFT ON RIVERVIEW ROAD, TURN RIGHT ON 237 ROAD, JOIN N2, TURN LEFT AND PROCEED STRAIGHT, TURN RIGHT TO JOIN ROAD R02, PROCEED STRAIGHT TO EMPANGENI, TAKE TURNER ROAD, STRAIGHT TO B-RANK RETURN BACK ON TURNER ROAD, TURN LEFT ON R34, TURN RIGHT TO A-RANK AND RETURN.				

		transport	CAZETTE
245		<b>_</b>	GAZETTE
- Sh		Department: Transport	LGKZNG22-2019-AUG
	ASSUMANCE SALAR	Province of KwaZulu-Natal	REGION: ALL
12.15	2207442209QU1	0053396 - MTUBATUBA TO MANDENI	
	FROM APPROVE BEFORE EMPAN TAXI RANK AND	IGENI, TURN RIGHT, JOIN ROAD R102, PASS EMPAI	NTHI ROAD, TURN LEFT ON RIVERVIEW ROAD, TURN RIGHT ON <b>2</b> 37 ROAD, JOIN N2, NGENI, PASS GINGINDLOVU, TURN RIGHT ON ROAD <b>P</b> 459, STRAIGHT TO MANDENI
		DNLY DROPPING OF PASSENGERS IS ALLOWED.	
12.16		053408 - MTUBATUBATO DURBAN.	
	ROAD, TURN LE PASSENGERS C STREET, TURN I	FT, STRAIGHT EMPANGENI, TURN RIGHT TO ROAE AN ONLY BE DONE) THAN JOIN M41 ROAD, PASS ( LEFT ON UMNGENI ROAD, PROCEED TO LEOPARD	YATHI ROAD, LEFT ON RIVERVIEW ROAD, TURN RIGHT ON 1237 ROAD, JOIN N2 1702, PASS EMPANGENI, STANGER, TONGAAT, VERULAM (DROPPING OFF CATEWAY AND JOIN M, PROCEED STRAIGHT TO DURBAN, TURN RIGHT ON ARGYLE ROAD, TURN RIGHT TO ALICE STREET STRAIGHT TO UMNGENI, TURN LEFT, ND RETURN NO IMMEDIATE PASSENGERS BETWEEN THE TWO POINTS.
	RESTRICTIONS:	NO PICKING UP ALONG THE ROUTE.	
	ALTERNATIVE R	OUTE.	
	PROCEED STRA STRAIGHT TO D	IGHT ON FREEWAY, PASS MTHUNZINI TOLLGATE, URBAN, JOIN ARGYLE STREET, TURN LEFT UMNG	THI ROAD, TURN LEFT ON RIVERVIEW ROAD, TURN RIGHT ON 237 ROAD, JOIN N2, MVOTI PLAZA, TURN LEFT ON M ROAD, PASS BALLITO, MHLANGA, LALUCIA, ENI ROAD, PROCEED LEOPARD ROAD, TURN RIGHT PROCEED TO WARWICK AD, TURN LEFT, PROCEED ON UMNGENI ROAD, STRAIGHT TO DURBAN STATION ANI
	ALTERNATIVE R	OUTE.	
	LEFT, PROCEED	STRAIGHT PASS MTHUNZINI TOLLGATE, UMVOTI	ATHI ROAD, TURN LEFT ON RIVERVIEW, TURN RIGHT ON 237 ROAD, JOIN N2, TURN PLAZA, TONGATHI TOLLGATE PROCEED STRAIGHT, TURN LEFT ON ROAD R02, SEED AND UMNGENI ROAD, STRAIGHT TO DURBAN STATION AND RETURN.
		G OF PASSENGERS IS ALLOWED.	
12.17	2207442207W31	0053398 - MTUBATUBA TO RICHARDS BAY	
		IGHT, TURN RIGHT ON D249, STRAIGHT TO ENSEL	ROAD, LEFT ON RIVERVIEW ROAD, TURN RIGHT ON 1237 ROAD, JOIN N2, TURN LEFT, ENI, DROP AND PROCEED ON ROAD 12517, CROSS N2, JOIN P231, STRAIGHT TO
12.18	220744220761100	053400 - MTUBATUBA TO NONGOMA.	
	RIGHT ON RIVER		RANK IN NONGOMA, FROM MTUBATUBA TAXI RANK, JOIN INYATHI ROAD, TURN SS HLABISA, NO PICKING UP ANDDROPPING OFF OF PASSENGERS, PROCEED AXI RANK AND RETURN.
12.19	22074422074400	053418 - NTONDWENI TAXI RANK TO MTUBATUBA	TAXI RANK.
	BUTHELEZI, HLA KHULEKANI STO SEBENZANATHI EMKHUHLWINI,	IZANE, SIKOTHINI STORE, NDIMANDE HIGH SCHOO RE, NDIMANDE BRIDGE, SEBENZANATHI TEA ROO TEA ROOM, MANZAMNANDI SCHOOL, MBONGWEN	ANK IN MTUBTUBA PASS ZAMANI STORE ON ROAD 1995, DUMA SCHOOL, MEYIWA, DL, WOZA STORE, EMBONGOLWENI AND KOIN RAOD D1913 TURN RIGHT PASS M, MANZAMNANDI SCHOOL, KHULEKANI STORE, NDIMANDE BRIDGE, II SCHOOL, BHEKUMUSA CHURCH, QEDUMONA STORE, EZAGILENI, EMGANWINI DA AND TURN RIGHT AT KWASQUMBE INTERSECTION THEN LEFT AT NKODIBE I RANK.
12.20	22074422074400	053407 - KWAMSANE TAXI RANK TO MTUBATUBA	TAXI RANK
	INYATHI ROAD,	TURN LEFT ON RIVERVIEW ROAD, THEN TURN RIG	RANK IN KWAMSANE TOWNSHIP FROM MTUBATUBA TAXI RANK, TURN LEFT ON GHT ON ROAD 1237, TURN LEFT ON N2 ROAD PASS FOUR OF US, MKHONZA, RANK AND RETURN NO RESTRICTION ON PICK UP AND DROP PASSENGERS.
12.21	22074422074400	053406 - VULAMEHLO TAXI RANK TO MTUBATUBA	TAXI RANK.
		ED TAXI RANK IN VULAMEHLO, PASS EMALANDA H TUBATUBA TAXI RANK AND RETURN.	P.SCHOOL, EMAJUBENI, BHEKANI EZINGQAWENI, KWANSISANDE JOIN ROAD 235,
12.22	22074422074400	053405 - RIVERVIEW TAXI RANK TO MTUBATUBA T	AXI RANK.
		ED TAXI RANK IN RIVERVIEW TO APPROVED TAXI F T TO MTUBATUBA TAXI RANK AND RETURN.	XANK IN MTUBATUBA, PROCEED ON RIVERVIEW ROAD, PASS MTUBATUBA PRIMARY
12.23	22074422074400	053404 - PHAPHASI TAXI RANK TO MTUBATUBA TA	XI RANK.
	STORE, JOIN RO	DAD P484, VIA SWELIHLE STORE, ESIGQOKWENI, N	ANK IN MTUBATUBA, PASS BONGANI STORE, DUTCH REFORM CHURCH, KWASHANDU KOMBOSE, MNYAKAZI, MDUNGE BUTCHERY, EMNGAMAZINI, FOUR OF US SERVICE ROAD, TURN RIGHT ON INYATHI ROAD, STRAIGHT TO MTUBATUBA TAXI RANK AND
	ALTERNATIVE R	OUTE	
	N2 AND JOIN RC		ANK IN MTUBATUBA. FROM 1784 ROAD VIA MYAKAZA, NKOMBOSE, BHOBOZA, CROSS JRN RIGHT TO JOIN INYATHI ROAD, AND TURN RIGHT AGAIN TO JOIN JOHNROSS TURN.
12.24		053403 - SOMKHELE TAXI RANK TO MTUBATUBA T	
		A, NKWALINI, MDOLOMBA, NINELA MANYAMFO, TH	ANK IN MTUBATUBA, PROCEED STRAIGHT TO ROAD 1235/1, PASS MGWAZENI ANDANANI STORE, ZAKHE BOTTLE STORE, MASUKU DIRECT TO MTUBATUBA TAXI
12.25	22074422074400	053402 - 8. FROM KWAMAZIBUKO TAXI RANK TO M	TUBATUBA TAXI RANK.
		ED TAXI RANK IN KWAMAZIBUKO TO APPROVED TA IADIDA, EKUPHELENI, NKODIBE N2 INTERSECTION	XI RANK IN MTUBATUBA, PASS ECHIBINI, PROCEED STRAIGHT ON 235/1, AND PASS I, ESKOM DIRECT TO MTUBATUBA TAXI RANK.





**REGION: ALL** 

12.26 2207442207TM10053401 - 7. MTUBATUBA TO HLUHLUWE.
FROM APPROVED TAXI RANK IN MTUBATUBA TO APPROVED TAXI RANK IN HLUHLUWE, FROM MTUBATUBA TAXI RANK, STRAIGHT TO JOHN ROSS HIGHWAY, JOIN ROAD R927, TURN LEFT JOINING RIVERVIEW ROAD, TURN RIGHT AND PROCEED STRAIGHT JOINING № ROAD, PROCEED STRAIGHT TO HLUHLUWE TAXI RANK AND RETURN.
12.27 22074422074400053399 - MTUBATUBA TO HLABISA
FROM APPROVED TAXI RANK IN MTUBATUBA TO APPROVED TAXI RANK IN HLABISA, FROM MTUBA TAXI RANK GO STRAIGHT, JOIN JOHN ROSS HIGHWAY, TURN LEFT JOIN ROAD P237, TURN RIGHT, JOIN ROAD P235-1, PROCEED STRAIGHT TO HLABISA AND RETURN.
12.28 22074422074400147455 - NKUNDUSI TAXI RANK TO MTUBATUBA TAXI RANK
FROM APPROVED TAXI RANK IN NKUNDUSI, JOIN ROAD D1992 TO APPROVED TAXI RANK IN MTUBATUBA, PASS NKUNDUSI, QAKWINI, MFEKAYI, EMPANGENI, JOIN ROAD P330, TURN RIGHT TO JOIN № ROAD AND TURN LEFT ON ROAD P237, NQIMULANE, TURN RIGHT ON JOHN ROSS HIGHWAY, STRAIGHT TO MTUBATUBA TAXI RANK AND RETURN.

	<b>transport</b> Department: Transport Province of KwaZulu-Natal		GAZETTE LGKZNG22-2019-AUG REGION: ALL	
1)	Application Number: APP0115384	2)	Gazette Number: LGKZNG22-2019-AUG	
3)	Applicant: THEMBINKOSI ZAKELE NALA ID NO. 6709095447082 Association: BHAMSHELA-APPELSBOSCH TAXI OWNERS ASS.	4)	Applicant Address: GLENSIDE VILLAGE GLENSIDE DALTON 3247	
5)	Existing Licence Holder: NOT APPLICABLE ID NO. NOT APPLICABLE	6)	Existing Licence Holder Address: NOT APPLICABLE	
7)	Type of application: NEW OPERATING LICENCE	8)	Operating Licence Number: LGKZN0403001128	
9)	Vehicle Type: MINIBUS TAXI	-, 10)	1 X 9-16 (SEATED) + 0 (STANDING)	
11)	Region: UMGUNGUNDLOVU	,		
12.2	INBOUND FROM BHAMSHELA (KPX0074)TO WARTBURG RANK NO.2- OFF ROAD TO MR25 (KPX0053) ROUTE: D1620,MR25 OUTBOUND FROM WARTBURG RANK NO.2- OFF ROAD TO MR25 (KPX0053) TO BHAMSHELA (KPX0074) ROUTE: MR25, D1620. 22068T22068T00047612 - BHAMSHELA TO DALTON			
12.2	INBOUND FROM BHAMSHELA (KPX0074) TO DALTON RANK NO2 (KPX0052) D1620, MR25, P63, P156, P342. OUTBOUND FROM DALTON RANK NO2 (KPX0052) TO BHAMSHELA (KPX0074) ROUTE: 342, P156, P63, MR25, D1620.			
12.3	22068T22068T00047614 - BHAMSHELA TO GREYTOWN INBOUND: FROM BHAMSHELA (KPX0074) TO GREYTOWN ROUTE: D1620, MR25, P63, P156, P342, P156, P342, P159, (MR6) OUTBOUND FROM (ORIGIN): GREYTOWN TO (DESTINATION): BHAMSHELA ROUTE: (MR6), P159, P342, P156, P63, MR25, D1620.			
12.4	22068T2202H110047615 - BHAMSHELA TO TONGAAT INBOUND FROM BHAMSHELA (KPX0074) TO TONGAAT ROUTE: D1620, MR25, (P2-2) OUTBOUND FROM TONGAAT TO BHAMSHELA (KPX0074) ROUTE: (P2-2), MR25, D1620.			
12.5	22068T22068T00047606 - BHAMSHELA TO PIETERMARITZBURG INBOUND (FORWARD) FROM BHAMSHELA (KPX0074) TO PIETERMARITZ STREET RANK NO.2- PATON TO GINMAN (KP0047) ROUTE: D1620, MR25, P424, MR6, BHAMBATHA (GREYTOWN), CHURCH, MASUKWANA(EAST), PIETERMARITZ OUTBOUND (RETURN) FROM PIETERMARITZ STREET RANK NO.2 PATON TO GINMAN (KP0047) TO BHAMSHELA (KPX0074)ROUTE: PIETERMARITZ, RETIEF, CHURCH, BHAMBATHA (GREYTOWN), MR6, P424, MR25, D1620.			
12.6	22068T2206LS10047621 - BHAMSHELA TO DURBAN INBOUND FROM BHAMSHELA (KPX0074) TO DURBAN D1620, MR25, (P2-2,P426,N2) OUTBOUND FROM DURBAN TO BHAMSHELA (KPX0074) ROUTE: (N2,P426,P2-2), MR25, D1620 ALTERNATE ROUTINGS			

		<b>transport</b> Department: Transport <b>Province of KwaZulu-Natal</b>		GAZETTE LGKZNG22-2019-AUG REGION: ALL	
1)	Application Nun	nber: APP0115386	2)	Gazette Number: LGKZNG22-2019-AUG	
3)	Applicant: MSM ID NO. 77111554 Association: KE		4)	Applicant Address: WARD 11 OTHULINILWEZULU AREA KEATES DRIFT 3010	
5)	Existing Licence ID NO. NOT APP	e Holder: NOT APPLICABLE PLICABLE	6)	Existing Licence Holder Address: NOT APPLICABLE	
7)	Type of applicat	tion: NEW OPERATING LICENCE	8)	Operating Licence Number: LKNKZN0117966	
9)	Vehicle Type: M	INIBUS TAXI	10)	1 X 9-16 (SEATED) + 0 (STANDING)	
11)	Region: UMZIN	YATHI			
12.1	21006521004R10056057 - KEAST DRIFT TO DURBAN FROM THE RANK OF R33 GREYTOWN ROUTE ON T JUNCTION OF R33 AND R74, TURN RIGHT TO JOIN DURBAN ROAD ON THE SECOND ROBOT, TURN LEFT AND JOIN R33 PM BURG ROAD STRAIGHT TO JOIN CHURCH STREET, TURN LEFT TO COMMERCIAL ROAD DIRECT TO N8, TURN LEFT TO OLD MAIN ROAD TO PINETOWN AND DROP OUR PASSENGERS IN ALL THE RANKS IN PINETOWN. FROM PINETOWN REJOIN N3 TO DURBAN AND DROP OUR PASSENGERS BACK TO KEATS DRIFT.				
12.2	21006S21006S0056058 - KEATES DRIFT TO GREYTOWN FROM KEATES DRIFT TO GREYTOWN AND RETURN FROM THE RANK OF R3 DUNDEE GREYTOWN ROUTE PICK AND DROP EMAWOZENI, INGOME, KWASHOBENI T JUNCTION OF ROAD R74 THEN TURN RIGHT JOIN DURBAN STREET TURN LEFT TO MAITLAND STREET TO SARGEAUNT STREET ON OFF LOAD PASSENGERS THERE SOME TIMES WE DELIVER PASSENGERS AROUND IN TOWN AND IN HOSPITAL AS WELL AS TO TAXI RANK IN SARGEAUNT STREET. TAKE PASSENGERS FROM GREYTOWN AND RETURN TO KEATES DRIFT AND DOING THE SAMETHING DONE WHEN GOING TO GREYTOWN. ON ARRIVAL TO KEATES DRIFT WE DELIVER PASSENGERS TO ESIPHONGWENI, FABENI, KOPI, EMBONGWENI WE TURN TO PASSENGERS TO KWANXAMALALA AND RETURN.				
12.3	21004S21004R00	0056093 - KEATES DRIFT TO KRANSKOP			
	FROM KEATES DRIFT TAXI RANK ON R33 DUNDEE ROAD, ON THE T-JUNCTION OF ROAD R74 TURN LEFT AND DROP PASSENGERS AT MVOZANA, DINGWANA, AND PROCEED INTO KRANSKOP TAXI RANK AND RETURN BACK TO KEATS DRIFT.				
12.4	21004S21004S00056095 - KEATES DRIFT TO EMABOVINI. FROM KEATS DRIFT TO TAXI RANK INTO R3 INTO EMABOVINI, AND INTO D1268 PASS LATA, MKHUPHULA KWAMTOLO AND PASS KWA-JELASI STORE AND PROCEED TO EMABOMVINI TAXI RANK AND RETURN.				
12.5	21004S21004S00	0056096 - KEATES DRIFT TO MUDEN			
		FROM KEATES DRIFT TAXI ON R33 TURN RIGHT ON R22 PICK AND DROP UNTIL T- JUNCTION OF MUDEN INTO GREYTOWN ROAD TURN INTO MUDEN AND PROCEED TO MUDEN TAXI RANK AND RETURN TO KEATES DRIFT.			
12.6	21004S2100H310	0056098 - KEATES DRIFT TO PITERMARITZBURG A	ND RETURN		
	ON THE SECON		RNOVER, MPOLWI	ION OF R33, TURN INTO R74, TURN RIGHT INTO DURBAN ROAD, ENI, DROP PASSENGERS, AND PROCEED TO PIETERMARITZBURG, RANK AND RETURN.	
12.7	21004S21004S00	0056100 - KEATES DRIFT TO TUGELA FERRY			
		RIFT TAXI RANK ON R33, INTO DUNDEE ROAD , P/ IG R33 ROAD, AND PROCEED TO TUGELA FERRY		RY AND PASS FABENI, KOPI, MZISHO, CHURCH OF SCOTLAND ETURN.	

		transport		GAZETTE	
236		Department:			
- XA		Transport		LGKZNG22-2019-AUG	
~	SUSSIANCE SUST	Province of KwaZulu-Natal		REGION: ALL	
1)	Application Nun	nber: APP0115388	2)	Gazette Number: LGKZNG22-2019-AUG	
'	Applicant: OC Z ID NO. 52092954 Association: GF		4)	Applicant Address: 185 YOLK STREET GREYTOWN 3250	
	Existing Licence ID NO. NOT APF	e Holder: NOT APPLICABLE PLICABLE	6)	Existing Licence Holder Address: NOT APPLICABLE	
7)	Type of applicat	tion: NEW OPERATING LICENCE	8)	Operating Licence Number: LKNKZN0152323	
	Vehicle Type: M		10)	1 X 15 (SEATED) + 0 (STANDING)	
11)	Region: UMGUN	IGUNDLOVU			
12.1	2202C72202EN10054514 - GREYTOWN TO ESTCOURT FROM APPROVED TAXI RANK IN GREYTOWN TO APPROVED TAXI RANK IN ESTCOURT DESCRIPTION: FROM TAXI RANK IN GREYTOWN, BELL STREET, TURN LEFT INTO DURBAN STREET, PROCEED ALONG, OFFLOADING AND LOADING PASSENGERS ALONG THE ROUTE, TURN RIGHT INTO R103 ROAD, PASS MOOI-RIVER, OFFLOADING AND LOADING ALONG TO R103, CONTINUE TO ESTCOURT, JOIN LORM STREET, TURN RIGHT TO DRUMMON STREET, TURN RIGHT TO CONNOR STREET, TURN LEFT INTO ALEXANDRA STREET, INTO RANK, OFFLOADING AND LOADING PASSENGERS, RETURN THE SAME ROUTE TO GREYTOWN, SARGEANT STREET TAXI RANK.				
12.2	2202C722068T10054519 - GREYTOWN TO PIETERMARITZBURG APPROVED TAXI RANK IN GREYTOWN TO APPROVED TAXI RANK IN PIETERMARITZBURG.				
	DESCRIPTION: PROCEED ALONG SARGEANT STREET, TURN LEFT TO SHEPSTONE STRET, PROCEED ALONG THE ROUTE TO JOIN 183, PASS SEVEN OAKS, LOADING AND OFFLOADING PASSENGERS ONLY, CONTINUE TO MPOLWENI, OFFLOADING ONLY, CONTINUE ALONG THE 83 TO PIETERMARITZBURG, JOIN CHURCH STREET TO MARKET SQUARE, OFFLOADING PASSENGERS, RETURN TO MASUKWANA TAXI RANK, DORPSPRUIT K.P. 20033, LOADING OF PASSENGERS, RETURN ALONG THE SAME ROUTE, OFFLOADING PASSENGERS TO GREYTOWN, SARGEANT STREET TAXI RANK.				
12.3	2202C72202C700054521 - APPROVED TAXI RANK IN GREYTOWN TO APPROVED TAXI RANK IN DALTON				
	DESCRIPTION: FROM TAXI RANK IN GREYTOWN, PROCEED ALONG SARGEANT STREET, TURN LEFT INTO SHEPSTONE STREET, PROCEED ALONG TH ROUTE, JOIN R33, PASS SEVEN OAKS, ALONG R33, TURN LEFT INTO DALTON63, JOIN R614, TURN RIGHT TO R614 TO DALTON TAXI RANK, OFFLOADING AND LOADING PASSENGERS, RETURN TO R614 TO NEW HANOVER, OFFLOADING PASSENGERS ONLY, RETURN TO R63 TO GREYTOWN, SARGEANT STREET TAXI RANK.				
12.4	2202C71205GJ10	0054530 - GREYTOWN TO JOHANNESBURG			
	FROM TAXI RANK IN GREYTOWN, BELL STREET, TURN LEFT TO DURBAN STREET, PROCEED ALONG TO R4, CONTINUE TO MUDEN P12-1, ALONG TO WEENEN R12-2, ALONG TO COLENSO 12-3, CONTINUE ALONG TO JOIN R103, ALONG R103, JOIN N3, CONTINUE ALONG N3, JOIN M2, TURN RIGHT TO BREE STREET, ALONG TO KING GEORGE TAXI RANK N025B, KING GEORGE STREET, JOHANNESBURG, OFFLOADING AND LOADING PASSENGERS, RETURN WITH SAME ROUTE				
	POMEROY, DUN AND CONTINUE PASSENGERS R FROM TAXI RAN ALONG TRAVEL	IK IN GREYTOWN, BELL STREET TURN RIGHT TO DURBAN OF IDEE PROCEED ALONG TO JOIN R& NEWCASTLE ALONG TO TO JOIN M2 AND TURN RIGHT TO BREE STREET ALONG TO EETURN WITH THE SAME R IK IN GREYTOWN, PROCEED ALONG SERGEANT STREET, TU	R26 PAS KING GE JRN LEF	ROCEED ALONG TO TURN LEFT TO R33 CONTINUE ALONG SSED STANDERTON AND HEILBURG ALONG TO R26 AND JOIN N3 SORGE STREET, JOHANNESBURG, OFFLOADING AND LOADING T TO SHEPSTONE STREET, ALONG THE ROUTE, TO JOIN <b>B</b> 3, AND LOADING, RETURN TO SARGEANT STREET TAXI RANK TO	
	FROM TAXI RANK IN GREYTOWN, BELL STREET, TURN RIGHT INTO DURBAN STREET, PROCEED ALONG TO R4, PASS WELGEGIND, TURN RIGHT TO D77, CONTINUE TO ENTEMBISWENI, OFFLOADING AND LOADING, RETURN TO GREYTOWN TAXI RANK WITH SAME ROUTE				

		<b>transport</b> Department: Transport Province of KwaZulu-Natal		GAZETTE LGKZNG22-2019-AUG REGION: ALL
1)	Application Nun	nber: APP0115392	2)	Gazette Number: LGKZNG22-2019-AUG
3)	Applicant: SI MA ID NO. 73012954 Association: INA		4)	Applicant Address: 198816 ITHWALENYE INANDA KWAZULULU NATAL 4309
5)	Existing Licence ID NO: 55011953	e Holder: ZAMAZISA SIMON MABASO 360088	6)	Existing Licence Holder Address: PO BOX 43687 INANDA KWAZULU NATAL KWA-ZULU NATAL 4310
7)	Type of applicat	tion: NORMAL TRANSFER	8)	Operating Licence Number: LGKZN1403001236
9)	Vehicle Type: M	INIBUS	10)	1 X 15 (SEATED) + 0 (STANDING)
11)	Region: GREAT	ER NORTH		
12.1	2206OA2206U20	0056571 - INANDA TO VERULAM		
	EMTSHEBHENI F APOSTOLIC CHU	POLICE STATION, RAMNANAS, DRAAIHOEK, ESIGXO	TSHENI, AMATIK	UQWINI, AFRIKA, STOP8, EMTSHEBHENI, RIGHT INTO M27, PASS WE CLINIC, SS, EBHODINI, ETAFALENI HARRIPERSAD, SIYABONGA ET, LEFT INTO IRELAND STREET AND PROCEED TO AN APPROVED
	RESTRICTIONS.			
		PASSENGERS TO BE PICKED UP FROM EKUPHAKA OF PASSENGERS ALONG THE ROUTE, BUT ONLY A		G THE ENTIRE DESCRIBED ROUTE UP TO ETAFULENI. NO TAFULENI.
	VERULAM TO IN	ANDA		
	RETURN.			
	FROM VERULAM PASS THE AREA	I TAXI RANK ON IRELAND STREET, TURN RIGHT INT S INDICATED ABOVE UP TO EMTSHEBHENI, LEFT IN	O IRELAND STRE NTO M25, ALONG I	ET, TURN RIGHT INTO WICK STREET, INTO 10/7 (INANDA ROAD), 1/25, UP TO EKUPHAKAMENI.
	RESTRICTIONS.			
	TO JUST BEFOR			IG THE TAXI RANK AND ALSO ALONG THE DESCRIBED ROUTE UP UP TO EKUPHAKAMENI, BUT ONLY DROPPING OFF OF

This gazette is also available free online at www.gpwonline.co.za

Printed by and obtainable from the Government Printer, Bosman Street, Private Bag X85, Pretoria, 0001. Contact Centre Tel: 012-748 6200. eMail: info.egazette@gpw.gov.za Publications: Tel: (012) 748 6053, 748 6061, 748 6065