

KwaZulu-Natal Province KwaZulu-Natal Provinsie

ISIFUNDAZWE SAKWAZULU-NATALI

# Provincial Gazette • Provinsiale Koerant • Igazethi Yesifundazwe


(Registered at the post office as a newspaper) • (As 'n nuusblad by die poskantoor geregistreer) (Irejistiwee njengephephandaba eposihhovisi)

# PIETERMARITZBURG

Vol. 13

26 SEPTEMBER 2019 26 SEPTEMBER 2019 26 KUMANDULO 2019 No. 2121

PART1 OF 2



IMPORTANT NOTICE OF OFFICE RELOCATION

# GOVERNMENT PRINTING WORKS PUBLICATIONS SECTION

Dear valued customer,

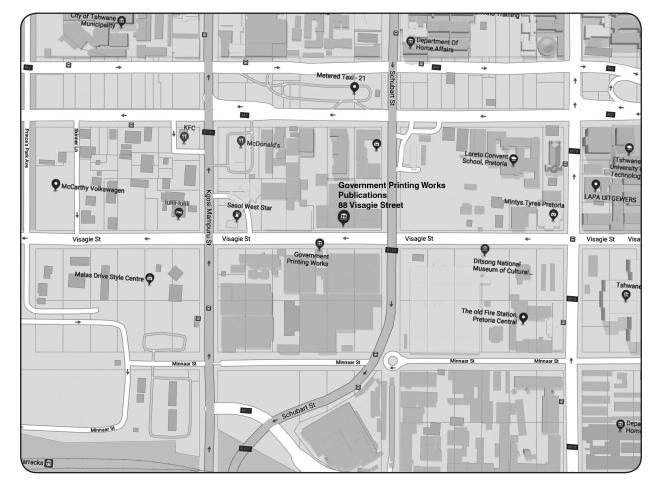
We would like to inform you that with effect from the 1<sup>st</sup> of November 2019, the Publications Section will be relocating to a new facility at the corner of **Sophie de Bruyn** and **Visagie Street**, **Pretoria**. The main telephone and facsimile numbers as well as the e-mail address for the Publications Section will remain unchanged.

Our New Address: 88 Visagie Street Pretoria 0001

Should you encounter any difficulties in contacting us via our landlines during the relocation period, please contact:

Ms Maureen Toka Assistant Director: Publications Cell: 082 859 4910 Tel: 012 748-6066

We look forward to continue serving you at our new address, see map below for our new location.



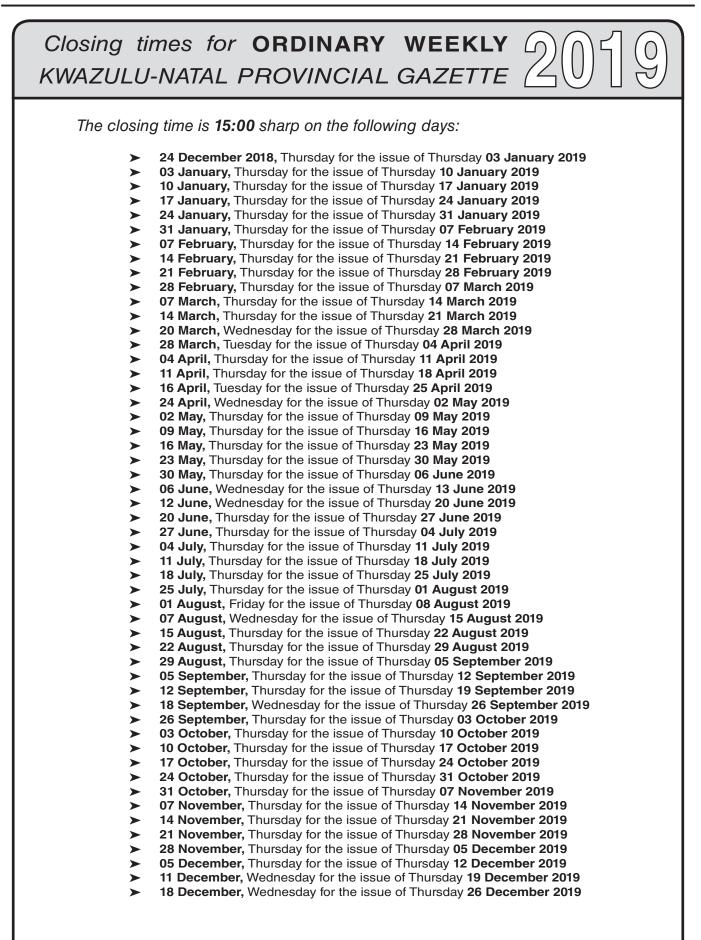
# **IMPORTANT NOTICE:**

THE GOVERNMENT PRINTING WORKS WILL NOT BE HELD RESPONSIBLE FOR ANY ERRORS THAT MIGHT OCCUR DUE TO THE SUBMISSION OF INCOMPLETE / INCORRECT / ILLEGIBLE COPY.

NO FUTURE QUERIES WILL BE HANDLED IN CONNECTION WITH THE ABOVE.

## CONTENTS

		Gazette	Page
		No.	No.
	<b>PROVINCIAL NOTICES • PROVINSIALE KENNISGEWINGS</b>		
125	Local Government: Municipal Property Rates Act (6/2004): uMshwathi Local Municipalty: Public notice calling for the inspection of the Supplementary Valuation Roll 2 and lodging of objections	2121	12
38	Road Carrier Permits: KwaZulu-Natal	2121	13



# **LIST OF TARIFF RATES** FOR PUBLICATION OF NOTICES

# **COMMENCEMENT: 1 APRIL 2018**

# NATIONAL AND PROVINCIAL

Notice sizes for National, Provincial & Tender gazettes 1/4, 2/4, 3/4, 4/4 per page. Notices submitted will be charged at R1008.80 per full page, pro-rated based on the above categories.

Pricing for National, Provincial - Variable Priced Notices						
Notice Type	Page Space	New Price (R)				
Ordinary National, Provincial	1/4 - Quarter Page	252.20				
Ordinary National, Provincial	2/4 - Half Page	504.40				
Ordinary National, Provincial	3/4 - Three Quarter Page	756.60				
Ordinary National, Provincial	4/4 - Full Page	1008.80				

# **EXTRA-ORDINARY**

All Extra-ordinary National and Provincial gazette notices are non-standard notices and attract a variable price based on the number of pages submitted.

The pricing structure for National and Provincial notices which are submitted as **Extra ordinary submissions** will be charged at R3026.32 per page.

The **Government Printing Works** (**GPW**) has established rules for submitting notices in line with its electronic notice processing system, which requires the use of electronic *Adobe* Forms. Please ensure that you adhere to these guidelines when completing and submitting your notice submission.

# **CLOSING TIMES FOR ACCEPTANCE OF NOTICES**

- 1. The *Government Gazette* and *Government Tender Bulletin* are weekly publications that are published on Fridays and the closing time for the acceptance of notices is strictly applied according to the scheduled time for each gazette.
- 2. Please refer to the Submission Notice Deadline schedule in the table below. This schedule is also published online on the Government Printing works website <u>www.gpwonline.co.za</u>

All re-submissions will be subject to the standard cut-off times. All notices received after the closing time will be rejected.

Government Gazette Type	Publication Frequency	Publication Date	Submission Deadline	Cancellations Deadline
National Gazette	Weekly	Friday	Friday 15h00 for next Friday	Tuesday, 15h00 - 3 working days prior to publication
Regulation Gazette	Weekly	Friday	Friday 15h00 for next Friday	Tuesday, 15h00 - 3 working days prior to publication
Petrol Price Gazette	Monthly	Tuesday before 1st Wednesday of the month	One day before publication	1 working day prior to publication
Road Carrier Permits	Weekly	Friday	Thursday 15h00 for next Friday	3 working days prior to publication
Unclaimed Monies (Justice, Labour or Lawyers)	January / September 2 per year	Last Friday	One week before publication	3 working days prior to publication
Parliament (Acts, White Paper, Green Paper)	As required	Any day of the week	None	3 working days prior to publication
Manuals	Bi- Monthly	2nd and last Thursday of the month	One week before publication	3 working days prior to publication
State of Budget (National Treasury)	Monthly	30th or last Friday of the month	One week before publication	3 working days prior to publication
Extraordinary Gazettes	As required	Any day of the week	Before 10h00 on publication date	Before 10h00 on publication date
Legal Gazettes A, B and C	Weekly	Friday	One week before publication	Tuesday, 15h00 - 3 working days prior to publication
Tender Bulletin	Weekly	Friday	Friday 15h00 for next Friday	Tuesday, 15h00 - 3 working days prior to publication
Gauteng	Weekly	Wednesday	Two weeks before publication	3 days <b>after</b> submission deadline
Eastern Cape	Weekly	Monday	One week before publication	3 working days prior to publication
Northern Cape	Weekly	Monday	One week before publication	3 working days prior to publication
North West	Weekly	Tuesday	One week before publication	3 working days prior to publication
KwaZulu-Natal	Weekly	Thursday	One week before publication	3 working days prior to publication
Limpopo	Weekly	Friday	One week before publication	3 working days prior to publication
Mpumalanga	Weekly	Friday	One week before publication	3 working days prior to publication

Government Gazette Type	Publication Frequency	Publication Date	Submission Deadline	Cancellations Deadline
Gauteng Liquor License Gazette	Monthly	Wednesday before the First Friday of the month	Two weeks before publication	3 working days <b>after</b> submission deadline
Northern Cape Liquor License Gazette	Monthly	First Friday of the month	Two weeks before publication	3 working days <b>after</b> submission deadline
National Liquor License Gazette	Monthly	First Friday of the month	Two weeks before publication	3 working days <b>after</b> submission deadline
Mpumalanga Liquor License Gazette	Bi-Monthly	Second & Fourth Friday	One week before publication	3 working days prior to publication

# EXTRAORDINARY GAZETTES

3. *Extraordinary Gazettes* can have only one publication date. If multiple publications of an *Extraordinary Gazette* are required, a separate Z95/Z95Prov *Adobe* Forms for each publication date must be submitted.

# **NOTICE SUBMISSION PROCESS**

- 4. Download the latest *Adobe* form, for the relevant notice to be placed, from the **Government Printing Works** website <u>www.gpwonline.co.za</u>.
- 5. The *Adobe* form needs to be completed electronically using *Adobe Acrobat / Acrobat Reader*. Only electronically completed *Adobe* forms will be accepted. No printed, handwritten and/or scanned *Adobe* forms will be accepted.
- 6. The completed electronic *Adobe* form has to be submitted via email to <u>submit.egazette@gpw.gov.za</u>. The form needs to be submitted in its original electronic *Adobe* format to enable the system to extract the completed information from the form for placement in the publication.
- 7. Every notice submitted **must** be accompanied by an official **GPW** quotation. This must be obtained from the *eGazette* Contact Centre.
- 8. Each notice submission should be sent as a single email. The email **must** contain **all documentation relating to a particular notice submission**.
  - 8.1. Each of the following documents must be attached to the email as a separate attachment:
    - 8.1.1. An electronically completed *Adobe* form, specific to the type of notice that is to be placed.
      - 8.1.1.1. For National *Government Gazette* or *Provincial Gazette* notices, the notices must be accompanied by an electronic Z95 or Z95Prov *Adobe* form
      - 8.1.1.2. The notice content (body copy) **MUST** be a separate attachment.
    - 8.1.2. A copy of the official **Government Printing Works** quotation you received for your notice. (*Please see Quotation section below for further details*)
    - 8.1.3. A valid and legible Proof of Payment / Purchase Order: **Government Printing Works** account customer must include a copy of their Purchase Order. **Non-Government Printing Works** account customer needs to submit the proof of payment for the notice
    - 8.1.4. Where separate notice content is applicable (Z95, Z95 Prov and TForm 3, it should **also** be attached as a separate attachment. (*Please see the Copy Section below, for the specifications*).
    - 8.1.5. Any additional notice information if applicable.

- 9. The electronic *Adobe* form will be taken as the primary source for the notice information to be published. Instructions that are on the email body or covering letter that contradicts the notice form content will not be considered. The information submitted on the electronic *Adobe* form will be published as-is.
- 10. To avoid duplicated publication of the same notice and double billing, Please submit your notice ONLY ONCE.
- 11. Notices brought to **GPW** by "walk-in" customers on electronic media can only be submitted in *Adobe* electronic form format. All "walk-in" customers with notices that are not on electronic *Adobe* forms will be routed to the Contact Centre where they will be assisted to complete the forms in the required format.
- 12. Should a customer submit a bulk submission of hard copy notices delivered by a messenger on behalf of any organisation e.g. newspaper publisher, the messenger will be referred back to the sender as the submission does not adhere to the submission rules.

# QUOTATIONS

- 13. Quotations are valid until the next tariff change.
  - 13.1. Take note: GPW's annual tariff increase takes place on 1 April therefore any quotations issued, accepted and submitted for publication up to 31 March will keep the old tariff. For notices to be published from 1 April, a quotation must be obtained from GPW with the new tariffs. Where a tariff increase is implemented during the year, GPW endeavours to provide customers with 30 days' notice of such changes.
- 14. Each quotation has a unique number.
- 15. Form Content notices must be emailed to the eGazette Contact Centre for a quotation.
  - 15.1. The *Adobe* form supplied is uploaded by the Contact Centre Agent and the system automatically calculates the cost of your notice based on the layout/format of the content supplied.
  - 15.2. It is critical that these *Adobe* Forms are completed correctly and adhere to the guidelines as stipulated by **GPW**.

#### 16. APPLICABLE ONLY TO GPW ACCOUNT HOLDERS:

- 16.1. GPW Account Customers must provide a valid GPW account number to obtain a quotation.
- 16.2. Accounts for **GPW** account customers **must** be active with sufficient credit to transact with **GPW** to submit notices.
  - 16.2.1. If you are unsure about or need to resolve the status of your account, please contact the GPW Finance Department prior to submitting your notices. (If the account status is not resolved prior to submission of your notice, the notice will be failed during the process).

#### 17. APPLICABLE ONLY TO CASH CUSTOMERS:

- 17.1. Cash customers doing **bulk payments** must use a **single email address** in order to use the **same proof of payment** for submitting multiple notices.
- 18. The responsibility lies with you, the customer, to ensure that the payment made for your notice(s) to be published is sufficient to cover the cost of the notice(s).
- 19. Each quotation will be associated with one proof of payment / purchase order / cash receipt.
  - 19.1. This means that the quotation number can only be used once to make a payment.

## COPY (SEPARATE NOTICE CONTENT DOCUMENT)

- 20. Where the copy is part of a separate attachment document for Z95, Z95Prov and TForm03
  - 20.1. Copy of notices must be supplied in a separate document and may not constitute part of any covering letter, purchase order, proof of payment or other attached documents.

The content document should contain only one notice. (You may include the different translations of the same notice in the same document).

20.2. The notice should be set on an A4 page, with margins and fonts set as follows:

Page size = A4 Portrait with page margins: Top = 40mm, LH/RH = 16mm, Bottom = 40mm; Use font size: Arial or Helvetica 10pt with 11pt line spacing;

Page size = A4 Landscape with page margins: Top = 16mm, LH/RH = 40mm, Bottom = 16mm; Use font size: Arial or Helvetica 10pt with 11pt line spacing;

#### CANCELLATIONS

- 21. Cancellation of notice submissions are accepted by GPW according to the deadlines stated in the table above in point 2. Non-compliance to these deadlines will result in your request being failed. Please pay special attention to the different deadlines for each gazette. Please note that any notices cancelled after the cancellation deadline will be published and charged at full cost.
- 22. Requests for cancellation must be sent by the original sender of the notice and must accompanied by the relevant notice reference number (N-) in the email body.

#### **A**MENDMENTS TO NOTICES

23. With effect from 01 October 2015, **GPW** will not longer accept amendments to notices. The cancellation process will need to be followed according to the deadline and a new notice submitted thereafter for the next available publication date.

#### REJECTIONS

- 24. All notices not meeting the submission rules will be rejected to the customer to be corrected and resubmitted. Assistance will be available through the Contact Centre should help be required when completing the forms. (012-748 6200 or email info.egazette@gpw.gov.za). Reasons for rejections include the following:
  - 24.1. Incorrectly completed forms and notices submitted in the wrong format, will be rejected.
  - 24.2. Any notice submissions not on the correct Adobe electronic form, will be rejected.
  - 24.3. Any notice submissions not accompanied by the proof of payment / purchase order will be rejected and the notice will not be processed.
  - 24.4. Any submissions or re-submissions that miss the submission cut-off times will be rejected to the customer. The Notice needs to be re-submitted with a new publication date.

#### **A**PPROVAL OF NOTICES

- 25. Any notices other than legal notices are subject to the approval of the Government Printer, who may refuse acceptance or further publication of any notice.
- 26. No amendments will be accepted in respect to separate notice content that was sent with a Z95 or Z95Prov notice submissions. The copy of notice in layout format (previously known as proof-out) is only provided where requested, for Advertiser to see the notice in final Gazette layout. Should they find that the information submitted was incorrect, they should request for a notice cancellation and resubmit the corrected notice, subject to standard submission deadlines. The cancellation is also subject to the stages in the publishing process, i.e. If cancellation is received when production (printing process) has commenced, then the notice cannot be cancelled.

## **GOVERNMENT PRINTER INDEMNIFIED AGAINST LIABILITY**

- 27. The Government Printer will assume no liability in respect of-
  - 27.1. any delay in the publication of a notice or publication of such notice on any date other than that stipulated by the advertiser;
  - 27.2. erroneous classification of a notice, or the placement of such notice in any section or under any heading other than the section or heading stipulated by the advertiser;
  - 27.3. any editing, revision, omission, typographical errors or errors resulting from faint or indistinct copy.

#### LIABILITY OF ADVERTISER

28. Advertisers will be held liable for any compensation and costs arising from any action which may be instituted against the Government Printer in consequence of the publication of any notice.

#### **CUSTOMER INQUIRIES**

Many of our customers request immediate feedback/confirmation of notice placement in the gazette from our Contact Centre once they have submitted their notice – While **GPW** deems it one of their highest priorities and responsibilities to provide customers with this requested feedback and the best service at all times, we are only able to do so once we have started processing your notice submission.

**GPW** has a 2-working day turnaround time for processing notices received according to the business rules and deadline submissions.

Please keep this in mind when making inquiries about your notice submission at the Contact Centre.

- 29. Requests for information, quotations and inquiries must be sent to the Contact Centre ONLY.
- 30. Requests for Quotations (RFQs) should be received by the Contact Centre at least **2 working days** before the submission deadline for that specific publication.

#### **PAYMENT OF COST**

- 31. The Request for Quotation for placement of the notice should be sent to the Gazette Contact Centre as indicated above, prior to submission of notice for advertising.
- 32. Payment should then be made, or Purchase Order prepared based on the received quotation, prior to the submission of the notice for advertising as these documents i.e. proof of payment or Purchase order will be required as part of the notice submission, as indicated earlier.
- 33. Every proof of payment must have a valid **GPW** quotation number as a reference on the proof of payment document.
- 34. Where there is any doubt about the cost of publication of a notice, and in the case of copy, an enquiry, accompanied by the relevant copy, should be addressed to the Gazette Contact Centre, **Government Printing Works**, Private Bag X85, Pretoria, 0001 email: <u>info.egazette@gpw.gov.za</u> before publication.
- 35. Overpayment resulting from miscalculation on the part of the advertiser of the cost of publication of a notice will not be refunded, unless the advertiser furnishes adequate reasons why such miscalculation occurred. In the event of underpayments, the difference will be recovered from the advertiser, and future notice(s) will not be published until such time as the full cost of such publication has been duly paid in cash or electronic funds transfer into the **Government Printing Works** banking account.
- 36. In the event of a notice being cancelled, a refund will be made only if no cost regarding the placing of the notice has been incurred by the **Government Printing Works**.
- 37. The **Government Printing Works** reserves the right to levy an additional charge in cases where notices, the cost of which has been calculated in accordance with the List of Fixed Tariff Rates, are subsequently found to be excessively lengthy or to contain overmuch or complicated tabulation.

#### **PROOF OF PUBLICATION**

- 38. Copies of any of the *Government Gazette* or *Provincial Gazette* can be downloaded from the **Government Printing Works** website <u>www.gpwonline.co.za</u> free of charge, should a proof of publication be required.
- 39. Printed copies may be ordered from the Publications department at the ruling price. The **Government Printing Works** will assume no liability for any failure to post or for any delay in despatching of such *Government Gazette*(s)

## **GOVERNMENT PRINTING WORKS CONTACT INFORMATION**

Physical Address:	Postal Address:	GPW Banking Details:
Government Printing Works	Private Bag X85	Bank: ABSA Bosman Street
149 Bosman Street	Pretoria	Account No.: 405 7114 016
Pretoria	0001	Branch Code: 632-005
For Gazette and Notice submiss	ions: Gazette Submissions:	E-mail: submit.egazette@gpw.gov.za
For queries and quotations, con	tact: Gazette Contact Centre:	E-mail: info.egazette@gpw.gov.za
		Tel: 012-748 6200
Contact person for subscribers	: Mrs M. Toka:	E-mail: subscriptions@gpw.gov.za
		Tel: 012-748-6066 / 6060 / 6058
		Fax: 012-323-9574

# PROVINCIAL NOTICES • PROVINSIALE KENNISGEWINGS

## **PROVINCIAL NOTICE 125 OF 2019**

## **UMshwathi Local Municipality**

#### MUNICIPAL NOTICE IN TERMS OF THE MUNICIPAL PROPERTY RATES ACT 6 OF 2004

# PUBLIC NOTICE CALLING FOR THE INSPECTION OF THE SUPPLEMENTARY VALUATION ROLL 2 AND LODGING OF OBJECTIONS

Notice is hereby given in terms of Section 49 (I) (a) (i) read together with Section 78 (1) and (2) of the Local Government: Municipal Property Rates Act, 2004 (Act No. 6 of 2004), hereinafter referred to as the "Act", that the uMshwathi Local Municipality's Supplementary Valuation Roll 2 for the period **01 July 2019 to 30 June 2020** will be open for public inspection at designated municipal venues from **19 July 2019 until 19 August 2019** during office hours.

<u>Designated Municipal Venues:</u> Main Office New Hanover Dalton, New Hanover and Wartburg Libraries Cool Air, New Hanover and Wartburg Cashier Offices Website: www.umshwathi.gov.za

An invitation is hereby made in terms of section 49(I) (a) (ii) read together with section 78 (2) of the Act that any owner of the property or other person who so desires should lodge an objection with the Municipal Manager in respect of any matter reflected in, or omitted from, the Supplementary Valuation Roll 2 within the above-mentioned time period. Attention is specifically drawn to the fact that, in terms of section **50 (2)** of the Act an objection must be in relation to a specific individual property and not against the supplementary valuation roll as such. The prescribed form for the lodging of an objection is obtainable from designated municipal venues as listed above. The completed forms must be returned to the Municipal Manager on or before the **19 August 2019** at the following address:

uMshwathi Local Municipality Private Bag X29 Wartburg 3233 Notice Number: P2019/20/01 Date: 16 July 2019

Mr. N Mabaso Municipal Manager

	transport         Department:         Transport         Province of KwaZulu-Natal		GAZETTE LGKZNG23-2019-SEP REGION: ALL
1)	Application Number: APP0014127	2)	Gazette Number: LGKZNG23-2019-SEP
3)	Applicant: ME MNCUBE ID NO. 5610155755086 Association: VRYHEID TAXI ASSOCIATION	4)	Applicant Address: P O BOX 2965 VRYHEID KWAZULU NATAL
			3100
5)	Existing Licence Holder: NOT APPLICABLE ID NO. NOT APPLICABLE	6)	Existing Licence Holder Address: NOT APPLICABLE
7)	Type of application: ADD AUTHORISATIONS/ROUTES	8)	Operating Licence Number: LGKZN0803000886
9)	Vehicle Type: NOT AVAILABLE	10)	1 X 15 (SEATED) + 0 (STANDING)
11)	Region: ZULULAND		
12.1	2207J62207J500047989 - BHEKUZULU TO VRYHEID FROM BHEKUZULU TAXI RANK TO VRYHEID PLAZAFROM BHEKUZULU THE SAME ROAD AND JOIN CHURCH STREET, CONTINUE WITH SAME AND TURN LEFT INTO SOUTH STREET, CONTINUE WITH THE SAME R BHEKUZULU TAXI RANK.	ROAD AND TU	IRN LEFT INTO WEST STREET, CONTINUE WITH THE SAME ROAD

	transport         Department:         Transport         Province of KwaZulu-Natal		GAZETTE LGKZNG23-2019-SEP REGION: ALL		
	Application Number: APP0096690	0)	Gazette Number: LGKZNG23-2019-SEP		
1) 3)	Application Number: AFF0090690 Applicant: L TSHOBENI ID NO. 4807040573085 Association: MANDINI-SUNDUMBILI AND TUGELA TAXI O.A	2) 4)	Applicant Address: P O BOX 3914 SUNDUMBILI 4491		
5)	Existing Licence Holder: NOT APPLICABLE ID NO. NOT APPLICABLE	6)	Existing Licence Holder Address: NOT APPLICABLE		
7)	Type of application: NEW OPERATING LICENCE	8)	Operating Licence Number: LGKZN0903000027		
9) 11)	Vehicle Type: MINIBUS Region: ILEMBE	10)	1 X 15 (SEATED) + 0 (STANDING)		
12.1	2206WA2206W900047517 - MANDINI TAXI RANK TO NONGOMA				
	FROM MANDINI TAXI RANK USE THE OUTWARDS ROUTES AS STATED BECOMING KING DINIZULU HIGHWAY IN ULUNDI WHICH CHANGES BA THEN IN NONGOMA STILL ALONG THE SAME ROUTE TURN LEFT INTO	CK TO R66 AF	TER PASSING ULUNDI,		
	REVERSE ROUTE.				
	FROM NONGOMA TAXI RANK TURN RIGHT INTO R66 THEN PROCEED	STRAIGHT TO	THE STARTING POINT USING THE SAME FORWARD ROUTE.		
12.2	2206WA2202H110047518 - MANDINI TO EMPANGENI FROM MANDINI TAXI RANK EITHER DRIVE ALONG ROAD NO.P459 THEN JOIN ROAD NO.258 TOWARDS R102 NORTHWARDS OR DRIVE ALONG ROAD NO.P459 BECOMING WHITE STREET AT ISITHEBE AND PROCEED ALONG AS DETAILED ABOVE IN ROUTE 2 TOWARDS R102,AT EMPANGENI R102 BECOMES GRANTHAM HIGHWAY THEN TURN RIGHT TOWARDS FOURTH AVENUE CIRCLE THEN LEFT AND DRIVE ALONG TANNER ROAD THEN RIGHT INTO A DRIVE-WAY WHICH LEADS TO EMPANGENI TAXI RANK A AND FINALLY LEFT INTO A LONG DISTANCE TAXI RANK. REVERSE ROUTE. FROM EMPANGENI TAXI RANK JOIN TANNER ROAD THEN TURN LEFT AND DRIVE INTO FOURTH AVENUE CIRCLE AND PROCEED ALONG R102, USE				
12.3	THE SAME FORWARD ROUTE TO DRIVE BACK TO THE STARTING POIL 2206WA1205GJ10047523 - MANDINI TO STANGER	NI.			
	FROM MANDINI TAXI RANK MAKE USE OF OUTWARD ROUTES AS DET BLYTHEDALE BEACH IN STANGER TURN RIGHT INTO LINK STREET A RANK. RETURN USING THE SAME ROUTE				
12.4	2206WA2206LS10047529 - MANDINI TAXI RANK TO DURBAN TAXI RANK FROM MANDINI TAXI RANK PROCEED ALONG AN OUTWARD ROAD FROM THE RANK THEN TURN RIGHT INTO ROAD NO.P459, DRIVE ALONG THEN TURN LEFT INTO ROAD NO.258 THEN PROCEED ONTO AN ON RAMP TO R102, TURN LEFT SOUTHWARDS ALONG R102.AT STANGER TURN LEFT INTO BLYTHEDALE BEACH DRIVE ALONG R74 AND THEN JOIN INTO N2 FREEWAY. PROCEED ALONG N2 FREEWAY AND TURN LEFT AT UMHLANGA INTO M41 LEFT INTO M4, THEN PROCEED TOWARDS THE CITY CENTRE ALONG M4 AND TURN RIGHT INTO M17W ARGYLE ROAD THEN LEFT INTO R102 UMGENI ROAD. PROCEED ALONG AND TURN RIGHT INTO LEOPOLD STREET THEN LEFT MARKET ROAD AND THEN JOIN WILLIAMS ROAD. TURN RIGHT INTO SMITH STREET THEN RIGHT INTO WARWICK AVENUE. RIGHT INTO ALICE STREET AND THEN LEFT INTO ALBERT STREET AND PARK ON THE RIGHT INTO THE TEACHER'S CENTRE TAXI RANK.				
	ALTERNATIVE ROUTE FROM MANDINI TAXI RANK PROCEED AS STATED ABOVE IN ROUTE 1.ALONG ROAD NO.258 TURN RIGHT INTO N2 FREEWAY DRIVE ALONG AND AT E.B CLOETE JUNCTION TURN LEFT INTO N3 TOWARDS EAST THEN JOIN OLD DUTCH ROAD BECOMING ALICE STREET THEN RIGHT INTO MARKET ROAD PROCEED ALONG AND DROP OFF PASSENGERS AT BEREA STATION THEN PROCEED ALONG WILLIAMS ROAD AND TURN RIGHT INTO SMIT STREET AND PROCEED AS STATED ABOVE TO THE FINAL DESTINATION.				
	RETURN ROUTE FROM TEACHER'S CENTRE TAXI RANK EITHER RIGHT INTO UMGENI ROAD TURN RIGHT INTO LEOPOLD STREET AND JOIN CANONGATE ROAD THEN PROCEED STRAIGHT INTO N3 FREEWAY AND DRIVE BACKWARDS USING THE SAME FORWARD ROUTE AS STATED ABOVE OR DRIVE ALONG UMGENI ROAD THEN PROCEED AS STATED IN THE FORWARD ROUTE ABOVE.				
12.5	2206WA2100DX10047487 - MANDINI TAXI RANK TO MELMOTH TAXI RA FROM MANDINI TAXI RANK USE THE OUTWARD ROUTES AS STATED STREET TURN RIGHT INTO VICTORIA STREET AND THEN TURN LEFT	IN ROUTE 2 AB			
	FROM MELMOTH TAXI RANK TURN RIGHT INTO VICTORIA STREET AN BACKWARDS TO THE STARTING POINT USING THE SAME FORWARD		PIET RETIEF STREET BECOMING R66 PROCEED ALONG		
12.6	2206WA22076110047489 - MANDINI TAXI RANK TO ULUNDI TAXI RANK FROM MANDINI TAXI RANK USE THE OUTWARD ROUTES AS STATED INTO KING DINIZULU HIGHWAY IN ULUNDI TURN RIGHT INTO PRINCES				
	REVERSE ROUTE. FROM ULUNDI TAXI RANK TURN RIGHT INTO PRINCESS MAGOGO STREET THEN LEFT INTO KING DINIZULU HIGHWAY BECOMING R66 THEN DRIVE BACKWARDS ALONG THE SAME FORWARD ROUTE.				

		<b>transport</b> Department: Transport Province of KwaZulu-Natal		GAZETTE LGKZNG23-2019-SEP REGION: ALL
12.7	FROM MANDINI ALSO CHANGES PROCEED ALON OSBORNE ROAL ALTERNATIVE R		LEFT AND JOIN R102.TURN LEFT AN JOHN ROSS HIGHWAY THEN RIGHT (I RANK.	ID
	STRAIGHT AND ALTERNATIVELY DRIVE ALONG R AND PROCEDO J BUTHELEZI DRIV TAXI RANK. REVERSE ROUT FROM ESHOWE BACKWARDS US	OAD NO.258 AND TURN LEFT INTO N2 FREE WAY TH ALONG R66 THEN LEFT TURN INTO KANGELA ROAD /E AND LEFT INTO OSBORNE ROAD THEN RIGHT IN	ED ABOVE TO THE FINAL DESTINAT IEN LEFT INTO R66 ESHOWE DIREC AND LEFT TURN IN TO MANGOSUTH TO A ROAD WHICH LEADS TO ESHO IT INTO JOHN ROSS HIGHWAY BECC ROSS HIGHWAY PROCEED INTO OSI	Tion 1U WE DMING ROAD NO.P323 AND THEN DRIVE BORNE ROAD, THEN RIGHT INTO
12.8	FROM MANDINI ALONG N2 FREE THEN TURN LEF STRAIGHT TO TH return route	IBA TAXI RANK DRIVE ALONG INKOSI MTUBATUBA F	D IN ROUTE 2 ABOVE THEN ALONG WSANE TOWNSHIP TURN RIGHT INT YATHI ROAD RIGHT AGAIN INTO INK	O ROAD NO.P237/ R618 PROCEED ALONG OSI MTUBATUBA ROAD THEN PROCEED
12.9	2206WA2209QTC FROM MANDINI GREEN STREET RETURN ROUTE	0047515 - UNIVERSITY PARK TO REKENS/ISITHEBE, TAXI RANK DRIVE ALONG AS DETAILED IN ROUTE 2 THEN DRIVE ALONG ALL THE MAIN STREETS SUCH UPON PICK-UP POINTS IN ISITHEBE INDUSTRIAL AR	ABOVE THEN AT ISITHEBE TURN LE AS YELLOW STREET , BROWN STRI	FT INTO BLUE STREET THEN GO ALONG EET, ORANGE STREET AND RED STREET.
12.10	FROM MANDINI	0047520 - MANDINI TAXI RANK TO EMPANGENI TAXI TAXI RANK TO EMPANGENI TAXI RANK, TURN RIGH NGENI TAXI RANK DROP OFF AND PICK UP AT THE I	FROM MANDINI ROBOT, TURN LEF	
12.11	FROM MANDINI	0047527 - MANDINI TAXI RANK TO MKUZE TAXI RANI TAXI RANK MAKE USE OF OUTWARDS ROUTES AS I TE 14 ABOVE AND ARRIVE AT MKUZE TAXI RANK.		THEN ALONG R102 PROCEED ALONG AS

	<b>transport</b> Department:         Transport         Province of KwaZulu-Natal		GAZETTE LGKZNG23-2019-SEP REGION: ALL	
1)	Application Number: APP0099602	2)	Gazette Number: LGKZNG23-2019-SEP	
3)	Applicant: TE TSHABALALA ID NO. 5008290738085 Association: MADADENI TAXI OWNERS ASSOCIATION	4)	Applicant Address: P.O BOX 4714 MADADENI 2951	
5)	Existing Licence Holder: NOT APPLICABLE ID NO. NOT APPLICABLE	6)	Existing Licence Holder Address: NOT APPLICABLE	
7)	Type of application: ADD AUTHORISATIONS/ROUTES	8)	Operating Licence Number: LGKZN0103000629	
9)	Vehicle Type: MINIBUS	10)	1 X 14 (SEATED) + 0 (STANDING)	
11)	Region: AMAJUBA			
12.1	K2NPR320008820L98657 - MADADENI TO NEWCASTLE MALL. FROM MADADENI TOWNSHIP IN SECTION 7 ALONG BHUNGANE ROAD PROCEED TO MBALENHLE TRADING STORE, AND RETURN ALONG BHUNGANE STREET, RIGHT TO MP 1, PICK AND DROP, RIGHT TO MP1 STREET, PICK AND DROP, LEFT TO UNNAMED STREET, PICK UP PASSENGERS, RIGHT TO MM1 STREET, PICK UP PASSENGERS, RIGHT TO MAD 9 (NKOSI MMJ NGUBANE), PICK UP PASSENGERS, RIGHT TO UNNAMED STREET PICK UP PASSENGERS, RIGHT TO UNNAMED STREET, PICK UP PASSENGERS, LEFT TO MR15 STREET, PICK UP PASSENGERS, RIGHT TO APARINCE MANGOSUTHU BUTHELEZI ROAD, LEFT TO PRINCE SHINGANGE ROAD, PICK UP PASSENGERS, RIGHT TO NKOSI BHAMBATHA ROAD, LEFT TO DR. F MDLALOSE STREET, LEFT TO AMAJUBA ROAD, PASS BP PETROL STATION, PASS AMAJUBA DISTRIET MUNICHALITY OFICES, RIGHT TO DR. MANDELA ROAD, RIGHT TO P483, PASS KWAMATHUKUZA, PICK AND DROP, LEFT TO N11, RIGHT TO ALLEN STREET, LEFT TO OAK STREET, LEFT TO NEWCASFLE MALL RAXI RANK AND RETURN ON THE SAME ROUTE TO MADADENI.			

		<b>transport</b> Department: Transport Province of KwaZulu-Natal		GAZETTE LGKZNG23-2019-SEP REGION: ALL
1)	Application Nur	nber: APP0101393	2)	Gazette Number: LGKZNG23-2019-SEP
3)	Applicant: W JIN ID NO. 72033003 Association: VF		4)	Applicant Address: P.O BOX 647 VRYHEID KWAZULU NATAL 3100
5)	Existing Licence ID NO. NOT APF	e Holder: NOT APPLICABLE LICABLE	6)	Existing Licence Holder Address: NOT APPLICABLE
7)	Type of applicat	ion: ADD AUTHORISATIONS/ROUTES	8)	Operating Licence Number: LGKZN0803000376
9)	Vehicle Type: M	INIBUS	10)	1 X 15 (SEATED) + 0 (STANDING)
11)	Region: ZULULA	ND		
12.1	2207J52100M100	047988 - VRYHEID PLAZA TO HLOBANE.		
	FROM VRYHEID TAXI RANK.	PLAZA TAXI RANK INTO STRETCH CRESCENT ROAD	D, TURN LEFT IN	TO R69 AND TURN RIGHT INTO P49 AND PROCEED TO HLOBANE

S S		<b>transport</b> Department: Transport Province of KwaZulu-Natal		GAZETTE LGKZNG23-2019-SEP REGION: ALL
1)	Application Nun	nber: APP0101397	2)	Gazette Number: LGKZNG23-2019-SEP
3)	Applicant: W JIN ID NO. 72033003 Association: VF		4)	Applicant Address: P.O BOX 647 VRYHEID KWAZULU NATAL 3100
5)	Existing Licence ID NO. NOT APF	e Holder: NOT APPLICABLE PLICABLE	6)	Existing Licence Holder Address: NOT APPLICABLE
7)	Type of applicat	ion: ADD AUTHORISATIONS/ROUTES	8)	Operating Licence Number: LGKZN0803000549
9)	Vehicle Type: M	INIBUS	10)	1 X 13 (SEATED) + 0 (STANDING)
11)	Region: ZULULA	AND		
12.1		0047988 - VRYHEID PLAZA TO HLOBANE. PLAZA TAXI RANK INTO STRETCH CRESCENT ROAE	D, TURN LEFT IN	TO R69 AND TURN RIGHT INTO P49 AND PROCEED TO HLOBANE

		<b>transport</b> Department: Transport Province of KwaZulu-Natal		GAZETTE LGKZNG23-2019-SEP REGION: ALL
1)	Application Nur	nber: APP0101401	2)	Gazette Number: LGKZNG23-2019-SEP
3)	Applicant: W JIN ID NO. 72033003 Association: VF		4)	Applicant Address: P.O BOX 647 VRYHEID KWAZULU NATAL 3100
5)	Existing Licence ID NO. NOT APP	e Holder: NOT APPLICABLE <sup>2</sup> LICABLE	6)	Existing Licence Holder Address: NOT APPLICABLE
7)	Type of applicat	tion: ADD AUTHORISATIONS/ROUTES	8)	Operating Licence Number: LGKZN0803000548
9)	Vehicle Type: M	INIBUS	10)	1 X 15 (SEATED) + 0 (STANDING)
11)	Region: ZULULA	AND		
12.1		0047988 - VRYHEID PLAZA TO HLOBANE. PLAZA TAXI RANK INTO STRETCH CRESCENT ROAI	D, TURN LEFT IN	TO R69 AND TURN RIGHT INTO P49 AND PROCEED TO HLOBANE

	<b>transport</b> Department:         Transport         Province of KwaZulu-Natal		GAZETTE LGKZNG23-2019-SEP REGION: ALL
1)	Application Number: APP0104840	2)	Gazette Number: LGKZNG23-2019-SEP
3)	Applicant: PST DLAMINI ID NO. 6707180555082 Association: VRYHEID TAXI ASSOCIATION	4)	Applicant Address: P O BOX 10038 VRYHEID KWAZULU- NATAL 3100
5)	Existing Licence Holder: NOT APPLICABLE ID NO. NOT APPLICABLE	6)	Existing Licence Holder Address: NOT APPLICABLE
7)	Type of application: ADD AUTHORISATIONS/ROUTES	8)	Operating Licence Number: LGKZN0803000421
9) 11)	Vehicle Type: MINIBUS Region: ZULULAND	10)	1 X 14 (SEATED) + 0 (STANDING)
12.1	2207J62207J500047989 - BHEKUZULU TO VRYHEID		
	FROM BHEKUZULU TAXI RANK TO VRYHEID PLAZAFROM BHEKUZUL THE SAME ROAD AND JOIN CHURCH STREET, CONTINUE WITH SAMI AND TURN LEFT INTO SOUTH STREET, CONTINUE WITH THE SAME I BHEKUZULU TAXI RANK.	E ROAD AND TU	IRN LEFT INTO WEST STREET, CONTINUE WITH THE SAME ROAD
12.2	2207J52100M100047988 - VRYHEID PLAZA TO HLOBANE.		
	FROM VRYHEID PLAZA TAXI RANK INTO STRETCH CRESCENT ROAD	), TURN LEFT IN	TO R69 AND TURN RIGHT INTO P49 AND PROCEED TO HLOBANE
12.3	2207J52207I800191940 - VRYHEID PLAZA TAXI RANK TO LAKE SIDE.		
	FROM VRYHEID PLAZA TAXI RANK TURN RIGHT INTO CHURCH STRE WITH THE SAME ROAD AND TURN INTO SOUTH STREET, CONTINUE TURN RIGHT INTO LAKE SIDE PARK TURN LEFT INTO SECOND STRI CONTINUE WITH THE SAME ROAD AND TURN RIGHT INTO VRYHEID	WITH THE SAM	E ROAD TURN RIGHT INTO EAST STREET, CONTINUE AND JOIN R34

		<b>transport</b> Department: Transport Province of KwaZulu-Natal		GAZETTE LGKZNG23-2019-SEP REGION: ALL
1)	Application Nur	nber: APP0104841	2)	Gazette Number: LGKZNG23-2019-SEP
3)	Applicant: PST ID NO. 67071809 Association: VF		4)	Applicant Address: P O BOX 10038 VRYHEID KWAZULU- NATAL 3100
5)	Existing Licence ID NO. NOT APP	e Holder: NOT APPLICABLE PLICABLE	6)	Existing Licence Holder Address: NOT APPLICABLE
7)	Type of applicat	tion: ADD AUTHORISATIONS/ROUTES	8)	Operating Licence Number: LGKZN0803000537
9)	Vehicle Type: M		10)	1 X 14 (SEATED) + 0 (STANDING)
11)	Region: ZULUL/	AND		
12.1	2207J62207J500	047989 - BHEKUZULU TO VRYHEID		
	THE SAME ROA	D AND JOIN CHURCH STREET,CONTINUE WITH SAM TINTO SOUTH STREET, CONTINUE WITH THE SAME	IE ROAD AND TU	ITO R69, TURN RIGHT INTO STRETCH CRESCENT , CONTINUE WITH RN LEFT INTO WEST STREET, CONTINUE WITH THE SAME ROAD N RIGHT INTO STRETCH CRESCENT AND TURN LEFT INTO
12.2	2207J52100M100	0047988 - VRYHEID PLAZA TO HLOBANE.		
	FROM VRYHEID TAXI RANK.	PLAZA TAXI RANK INTO STRETCH CRESCENT ROA	D, TURN LEFT IN	TO R69 AND TURN RIGHT INTO P49 AND PROCEED TO HLOBANE
12.3	FROM VRYHEID WITH THE SAME TURN RIGHT IN	E ROAD AND TURN INTO SOUTH STREET, CONTINUE	EET CONTINUE N E WITH THE SAM REET AND COME	WITH THE SAME ROAD TURN LEFT INTO WEST STREET, CONTINUE E ROAD TURN RIGHT INTO EAST STREET, CONTINUE AND JOIN R34 BACK TO R43 AND TURN RIGHT INTO STRECT CRESCENT

	transport Department: Transport Province of KwaZulu-Natal		GAZETTE LGKZNG23-2019-SEP REGION: ALL
1)	Application Number: APP0106439	2)	Gazette Number: LGKZNG23-2019-SEP
3)	Applicant: ZE NTANZI ID NO. 5805155654087 Association: VULINDLELA TAXI ASSOCIATION	4)	Applicant Address: 179 ANTENO ROAD MONTCLAIR 4004
5)	Existing Licence Holder: NOT APPLICABLE ID NO. NOT APPLICABLE	6)	Existing Licence Holder Address: NOT APPLICABLE
7)	Type of application: NEW OPERATING LICENCE	8)	Operating Licence Number: NOTAVAILABLE
9) 11)	Vehicle Type: MINIBUS Region: UTHUNGULU	10)	1 X 14 (SEATED) + 0 (STANDING)
12.1	2207EP2207EP00146648 - CHARTER SERVICE VULINDLELA TAXI RANK TO POINT WITHIN THE PROVINCE C	F KZN ONLY. NO PICKIN	NG UP OR SETTING DWON OF PASSENGERS EN ROUTE.

		<b>transport</b> Department: Transport Province of KwaZulu-Natal		GAZETTE LGKZNG23-2019-SEP REGION: ALL
1)	Application Nur	nber: APP0106539	2)	Gazette Number: LGKZNG23-2019-SEP
3)	Applicant: TE N ID NO. 62062153 Association: IKI		4)	Applicant Address: PO BOX 296 PONGOLA
				3170
5)	Existing Licenc ID NO. NOT APF	e Holder: NOT APPLICABLE PLICABLE	6)	Existing Licence Holder Address: NOT APPLICABLE
7)	Type of application	tion: ADD AUTHORISATIONS/ROUTES	8)	Operating Licence Number: LGKZN0803000685
9)	Vehicle Type: N	INIBUS	10)	1 X 15 (SEATED) + 0 (STANDING)
11)	Region: ZULUL/	AND		
12.1	DESCRIPTION: I DROP OFF, PRO N2 TO ITSHELE DROOP OFF, CO	CEED WITH N2 TO KWALUBISI PICK UP AND DROP O JUBA PICK UP AND DROOP OFF , CONTINUE WITH N2	FF, PROCEED V , LEAVE N2 AN D DROP OFF, C	TURN RIGHT IN TO N2 AND PROCEED TO MADANYINI PICK UP AND VITH N2 TO GODLWAYO PICK UP AND DROP OFF, PROCEED WITH D TURN LEFT TO D1867, PROCEED TO BELGRADE PICK UP AND ONTINUE WITH DL 867, LEAVE D1867 AND TURN LEFT TO DL 869

	transport         Department:         Transport         Province of KwaZulu-Natal		GAZETTE LGKZNG23-2019-SEP REGION: ALL
1)	Application Number: APP0106540	2)	Gazette Number: LGKZNG23-2019-SEP
3)	Applicant: SP SIKHAKHANE ID NO. 6011175429084 Association: IKHWEZI LOCAL AND LONG DISTANCE TA	4)	Applicant Address: P O BOX 296 PONGOLA
			3170
5)	Existing Licence Holder: NOT APPLICABLE ID NO. NOT APPLICABLE	6)	Existing Licence Holder Address: NOT APPLICABLE
7)	Type of application: ADD AUTHORISATIONS/ROUTES	8)	Operating Licence Number: LGKZN0803001204
9)	Vehicle Type: MINIBUS	10)	1 X 15 (SEATED) + 0 (STANDING)
11)	Region: ZULULAND		
12.1	KZNNRCBC601NS122779 - PONGOLA TO PONGOLA (NTUMBANE) DESCRIPTION: PONGOLA TO PONGOLA (NTUMBANE) FROM PONGOLA DROP OFF, PROCEED WITH N2 TO KWALUBISI PICK UP AND DROP OF N2 TO ITSHELEJUBA PICK UP AND DROOP OFF, CONTINUE WITH N2, DROOP OFF, CONTINUE WITH D1867 TO KHIPHUNYAWO PICK UP AND PROCEED TO KWAMASHAYA TAXI RANK AND RETURN WITH THE SAM	F, PROCEED V LEAVE N2 AN DROP OFF, C	WITH N2 TO GODLWAYO PICK UP AND DROP OFF, PROCEED WITH D TURN LEFT TO D1867, PROCEED TO BELGRADE PICK UP AND

	<b>transport</b> Department:         Transport         Province of KwaZulu-Natal		GAZETTE LGKZNG23-2019-SEP REGION: ALL
1)	Application Number: APP0106541	2)	Gazette Number: LGKZNG23-2019-SEP
3)	Applicant: TE MAHLINZA ID NO. 6206215353084 Association: IKHWEZI LOCAL AND LONG DISTANCE TA	4)	Applicant Address: PO BOX 296 PONGOLA
			3170
5)	Existing Licence Holder: NOT APPLICABLE ID NO. NOT APPLICABLE	6)	Existing Licence Holder Address: NOT APPLICABLE
7)	Type of application: ADD AUTHORISATIONS/ROUTES	8)	Operating Licence Number: LGKZN0803000650
9)	Vehicle Type: MINIBUS	10)	1 X 15 (SEATED) + 0 (STANDING)
11)	Region: ZULULAND		
12.1	KZNNRCBC601NS122779 - PONGOLA TO PONGOLA (NTUMBANE) DESCRIPTION: PONGOLA TO PONGOLA (NTUMBANE) FROM PONGOL DROP OFF, PROCEED WITH N2 TO KWALUBISI PICK UP AND DROP O N2 TO ITSHELEJUBA PICK UP AND DROOP OFF, CONTINUE WITH N2 DROOP OFF, CONTINUE WITH D1867 TO KHIPHUNYAWO PICK UP ANI PROCEED TO KWAMASHAYA TAXI RANK AND RETURN WITH THE SAT	FF, PROCEED V , LEAVE N2 ANI D DROP OFF, C	WITH N2 TO GODLWAYO PICK UP AND DROP OFF, PROCEED WITH D TURN LEFT TO D1867, PROCEED TO BELGRADE PICK UP AND

	transport Department: Transport Province of KwaZulu-Natal		GAZETTE LGKZNG23-2019-SEP REGION: ALL
1)	Application Number: APP0106542	2)	Gazette Number: LGKZNG23-2019-SEP
3)	Applicant: TE MAHLINZA ID NO. 6206215353084 Association: IKHWEZI LOCAL AND LONG DISTANCE TA	4)	Applicant Address: PO BOX 296 PONGOLA
			3170
5)	Existing Licence Holder: NOT APPLICABLE ID NO. NOT APPLICABLE	6)	Existing Licence Holder Address: NOT APPLICABLE
7)	Type of application: ADD AUTHORISATIONS/ROUTES	8)	Operating Licence Number: LGKZN0803000533
9)	Vehicle Type: MINIBUS	10)	1 X 15 (SEATED) + 0 (STANDING)
11)	Region: ZULULAND		
12.1	KZNNRCBC601NS122779 - PONGOLA TO PONGOLA (NTUMBANE) DESCRIPTION: PONGOLA TO PONGOLA (NTUMBANE) FROM PONGOL DROP OFF, PROCEED WITH N2 TO KWALUBISI PICK UP AND DROP O N2 TO ITSHELEJUBA PICK UP AND DROOP OFF, CONTINUE WITH N2 DROOP OFF, CONTINUE WITH D1867 TO KHIPHUNYAWO PICK UP ANI PROCEED TO KWAMASHAYA TAXI RANK AND RETURN WITH THE SAM	FF, PROCEED V , LEAVE N2 AN D DROP OFF, C	WITH N2 TO GODLWAYO PICK UP AND DROP OFF, PROCEED WITH D TURN LEFT TO D1867, PROCEED TO BELGRADE PICK UP AND

	transport         Department:         Transport         Province of KwaZulu-Natal		GAZETTE LGKZNG23-2019-SEP REGION: ALL
1)	Application Number: APP0106543	2)	Gazette Number: LGKZNG23-2019-SEP
3)	Applicant: SP SIKHAKHANE ID NO. 6011175429084 Association: IKHWEZI LOCAL AND LONG DISTANCE TA	4)	Applicant Address: P O BOX 296 PONGOLA
			3170
5)	Existing Licence Holder: NOT APPLICABLE ID NO. NOT APPLICABLE	6)	Existing Licence Holder Address: NOT APPLICABLE
7)	Type of application: ADD AUTHORISATIONS/ROUTES	8)	Operating Licence Number: LGKZN0803000355
9)	Vehicle Type: MINIBUS	10)	1 X 15 (SEATED) + 0 (STANDING)
11)	Region: ZULULAND		
12.1	KZNNRCBC601NS122779 - PONGOLA TO PONGOLA (NTUMBANE) DESCRIPTION: PONGOLA TO PONGOLA (NTUMBANE) FROM PONGOL DROP OFF, PROCEED WITH N2 TO KWALUBISI PICK UP AND DROP OF N2 TO ITSHELEJUBA PICK UP AND DROOP OFF, CONTINUE WITH N2 DROOP OFF, CONTINUE WITH D1867 TO KHIPHUNYAWO PICK UP AND PROCEED TO KWAMASHAYA TAXI RANK AND RETURN WITH THE SAM	FF, PROCEED V , LEAVE N2 AN D DROP OFF, C	WITH N2 TO GODLWAYO PICK UP AND DROP OFF, PROCEED WITH D TURN LEFT TO D1867, PROCEED TO BELGRADE PICK UP AND

	transport         Department:         Transport         Province of KwaZulu-Natal		GAZETTE LGKZNG23-2019-SEP REGION: ALL
1)	Application Number: APP0106545	2)	Gazette Number: LGKZNG23-2019-SEP
3)	Applicant: SP SIKHAKHANE ID NO. 6011175429084 Association: IKHWEZI LOCAL AND LONG DISTANCE TA	4)	Applicant Address: P O BOX 296 PONGOLA
			3170
5)	Existing Licence Holder: NOT APPLICABLE ID NO. NOT APPLICABLE	6)	Existing Licence Holder Address: NOT APPLICABLE
7)	Type of application: ADD AUTHORISATIONS/ROUTES	8)	Operating Licence Number: LGKZN0803000404
9)	Vehicle Type: MINIBUS	10)	1 X 15 (SEATED) + 0 (STANDING)
11)	Region: ZULULAND		
12.1	KZNNRCBC601NS122779 - PONGOLA TO PONGOLA (NTUMBANE) DESCRIPTION: PONGOLA TO PONGOLA (NTUMBANE) FROM PONGOLA DROP OFF, PROCEED WITH N2 TO KWALUBISI PICK UP AND DROP OF N2 TO ITSHELEJUBA PICK UP AND DROP OFF, CONTINUE WITH N2, DROOP OFF, CONTINUE WITH D1867 TO KHIPHUNYAWO PICK UP AND PROCEED TO KWAMASHAYA TAXI RANK AND RETURN WITH THE SAM	F, PROCEED V LEAVE N2 AN DROP OFF, C	WITH N2 TO GODLWAYO PICK UP AND DROP OFF, PROCEED WITH D TURN LEFT TO D1867, PROCEED TO BELGRADE PICK UP AND

	transport         Department:         Transport         Province of KwaZulu-Natal		GAZETTE LGKZNG23-2019-SEP REGION: ALL
1)	Application Number: APP0106563	2)	Gazette Number: LGKZNG23-2019-SEP
3)	Applicant: VP KHUMALO ID NO. 6210045377081 Association: IKHWEZI LOCAL AND LONG DISTANCE TA	4)	Applicant Address: PO BOX 1207 PONGOLA
			3170
5)	Existing Licence Holder: NOT APPLICABLE ID NO. NOT APPLICABLE	6)	Existing Licence Holder Address: NOT APPLICABLE
7)	Type of application: ADD AUTHORISATIONS/ROUTES	8)	Operating Licence Number: LGKZN0803000004
9)	Vehicle Type: MINIBUS	10)	1 X 15 (SEATED) + 0 (STANDING)
11)	Region: ZULULAND		
12.1	KZNNRCBC601NS122779 - PONGOLA TO PONGOLA (NTUMBANE) DESCRIPTION: PONGOLA TO PONGOLA (NTUMBANE) FROM PONGO DROP OFF, PROCEED WITH N2 TO KWALUBISI PICK UP AND DROP O N2 TO ITSHELEJUBA PICK UP AND DROOP OFF, CONTINUE WITH N2 DROOP OFF, CONTINUE WITH D1867 TO KHIPHUNYAWO PICK UP AN PROCEED TO KWAMASHAYA TAXI RANK AND RETURN WITH THE SA	DFF, PROCEED \ 2 , LEAVE N2 AN ND DROP OFF, C	VITH N2 TO GODLWAYO PICK UP AND DROP OFF, PROCEED WITH D TURN LEFT TO D1867, PROCEED TO BELGRADE PICK UP AND

	transport         Department:         Transport         Province of KwaZulu-Natal		GAZETTE LGKZNG23-2019-SEP REGION: ALL
1)	Application Number: APP0106597	2)	Gazette Number: LGKZNG23-2019-SEP
3)	Applicant: MBONGENI HAMILTON ZULU ID NO. 7411275479089 Association: IKHWEZI LOCAL AND LONG DISTANCE TA	4)	Applicant Address: P O BOX 520 PONGOLA
			3170
5)	Existing Licence Holder: NOT APPLICABLE ID NO. NOT APPLICABLE	6)	Existing Licence Holder Address: NOT APPLICABLE
7)	Type of application: ADD AUTHORISATIONS/ROUTES	8)	Operating Licence Number: LGKZN0803001267
9)	Vehicle Type: MINIBUS	10)	1 X 15 (SEATED) + 0 (STANDING)
11)	Region: ZULULAND		
12.1	KZNNRCBC601NS122779 - PONGOLA TO PONGOLA (NTUMBANE) DESCRIPTION: PONGOLA TO PONGOLA (NTUMBANE) FROM PONGOLA DROP OFF, PROCEED WITH N2 TO KWALUBISI PICK UP AND DROP OFF N2 TO ITSHELEJUBA PICK UP AND DROOP OFF, CONTINUE WITH N2, DROOP OFF, CONTINUE WITH D1867 TO KHIPHUNYAWO PICK UP AND PROCEED TO KWAMASHAYA TAXI RANK AND RETURN WITH THE SAM	F, PROCEED \ LEAVE N2 AN DROP OFF, C	WITH N2 TO GODLWAYO PICK UP AND DROP OFF, PROCEED WITH D TURN LEFT TO D1867, PROCEED TO BELGRADE PICK UP AND

	<b>transport</b> Department:         Transport         Province of KwaZulu-Natal		GAZETTE LGKZNG23-2019-SEP REGION: ALL
1)	Application Number: APP0106603	2)	Gazette Number: LGKZNG23-2019-SEP
3)	Applicant: NG ZULU ID NO. 5410290759089 Association: IKHWEZI LOCAL AND LONG DISTANCE TA	4)	Applicant Address: P.O. BOX 1704 PONGOLA
			3170
5)	Existing Licence Holder: NOT APPLICABLE ID NO. NOT APPLICABLE	6)	Existing Licence Holder Address: NOT APPLICABLE
7)	Type of application: ADD AUTHORISATIONS/ROUTES	8)	Operating Licence Number: LGKZN0803000859
9)	Vehicle Type: MINIBUS	10)	1 X 15 (SEATED) + 0 (STANDING)
11)	Region: ZULULAND		
12.1	KZNNRCBC601NS122779 - PONGOLA TO PONGOLA (NTUMBANE) DESCRIPTION: PONGOLA TO PONGOLA (NTUMBANE) FROM PONGOL DROP OFF, PROCEED WITH N2 TO KWALUBISI PICK UP AND DROP OI N2 TO ITSHELEJUBA PICK UP AND DROOP OFF, CONTINUE WITH N2 DROOP OFF, CONTINUE WITH D1867 TO KHIPHUNYAWO PICK UP AND PROCEED TO KWAMASHAYA TAXI RANK AND RETURN WITH THE SAM	FF, PROCEED V , LEAVE N2 AN D DROP OFF, C	WITH N2 TO GODLWAYO PICK UP AND DROP OFF, PROCEED WITH D TURN LEFT TO D1867, PROCEED TO BELGRADE PICK UP AND

	transport Department: Transport Province of KwaZulu-Natal		GAZETTE LGKZNG23-2019-SEP REGION: ALL
1)	Application Number: APP0106621	2)	Gazette Number: LGKZNG23-2019-SEP
3)	Applicant: SE SIMELANE ID NO. 5804100578087 Association: IKHWEZI LOCAL AND LONG DISTANCE TA	4)	Applicant Address: PO BOX 1307 PONGOLA
			3170
5)	Existing Licence Holder: NOT APPLICABLE ID NO. NOT APPLICABLE	6)	Existing Licence Holder Address: NOT APPLICABLE
7)	Type of application: ADD AUTHORISATIONS/ROUTES	8)	Operating Licence Number: LGKZN0803001268
9)	Vehicle Type: MINIBUS	10)	1 X 15 (SEATED) + 0 (STANDING)
11)	Region: ZULULAND		
12.1	KZNNRCBC601NS122779 - PONGOLA TO PONGOLA (NTUMBANE) DESCRIPTION: PONGOLA TO PONGOLA (NTUMBANE) FROM PONGOL DROP OFF, PROCEED WITH N2 TO KWALUBISI PICK UP AND DROP OI N2 TO ITSHELEJUBA PICK UP AND DROOP OFF, CONTINUE WITH N2 DROOP OFF, CONTINUE WITH D1867 TO KHIPHUNYAWO PICK UP AND PROCEED TO KWAMASHAYA TAXI RANK AND RETURN WITH THE SAM	FF, PROCEED V , LEAVE N2 AN D DROP OFF, C	WITH N2 TO GODLWAYO PICK UP AND DROP OFF, PROCEED WITH D TURN LEFT TO D1867, PROCEED TO BELGRADE PICK UP AND

	transport         Department:         Transport         Province of KwaZulu-Natal		GAZETTE LGKZNG23-2019-SEP REGION: ALL
1)	Application Number: APP0106625	2)	Gazette Number: LGKZNG23-2019-SEP
3)	Applicant: HN MALINGA ID NO. 6104100737083 Association: IKHWEZI LOCAL AND LONG DISTANCE TA	4)	Applicant Address: P. O. BOX 1709 PONGOLA 3170
5)	Existing Licence Holder: NOT APPLICABLE ID NO. NOT APPLICABLE	6)	Existing Licence Holder Address: NOT APPLICABLE
7)	Type of application: ADD AUTHORISATIONS/ROUTES	8)	Operating Licence Number: LGKZN0803000768
9)	Vehicle Type: MINIBUS	10)	1 X 15 (SEATED) + 0 (STANDING)
11)	Region: ZULULAND		
12.1	KZNNRCBC601NS122779 - PONGOLA TO PONGOLA (NTUMBANE) DESCRIPTION: PONGOLA TO PONGOLA (NTUMBANE) FROM PONGOLA TAXI RANK, TURN RIGHT IN TO N2 AND PROCEED TO MADANYINI PICK UP AND DROP OFF, PROCEED WITH N2 TO KWALUBISI PICK UP AND DROP OFF, PROCEED WITH N2 TO GODLWAYO PICK UP AND DROP OFF, PROCEED WITH N2 TO ITSHELEJUBA PICK UP AND DROOP OFF, CONTINUE WITH N2, LEAVE N2 AND TURN LEFT TO D1867, PROCEED TO BELGRADE PICK UP AND DROOP OFF, CONTINUE WITH D1867 TO KHIPHUNYAWO PICK UP AND DROP OFF, CONTINUE WITH DL 867, LEAVE D1867 AND TURN LEFT TO DL 869 PROCEED TO KWAMASHAYA TAXI RANK AND RETURN WITH THE SAME ROUTE.		

	transport Department: Transport Province of KwaZulu-Natal		GAZETTE LGKZNG23-2019-SEP REGION: ALL
1)	Application Number: APP0106630	2)	Gazette Number: LGKZNG23-2019-SEP
3)	Applicant: MBONGENI HAMILTON ZULU ID NO. 7411275479089 Association: IKHWEZI LOCAL AND LONG DISTANCE TA	4)	Applicant Address: P O BOX 520 PONGOLA
			3170
5)	Existing Licence Holder: NOT APPLICABLE ID NO. NOT APPLICABLE	6)	Existing Licence Holder Address: NOT APPLICABLE
7)	Type of application: ADD AUTHORISATIONS/ROUTES	8)	Operating Licence Number: LGKZN0803000936
9)	Vehicle Type: MIDIBUS	10)	1 X 21 (SEATED) + 0 (STANDING)
11)	Region: ZULULAND		
12.1	KZNNRCBC601NS122779 - PONGOLA TO PONGOLA (NTUMBANE) DESCRIPTION: PONGOLA TO PONGOLA (NTUMBANE) FROM PONGOLA TAXI RANK, TURN RIGHT IN TO N2 AND PROCEED TO MADANYINI PICK UP AND DROP OFF, PROCEED WITH N2 TO KWALUBISI PICK UP AND DROP OFF, PROCEED WITH N2 TO GODLWAYO PICK UP AND DROP OFF, PROCEED WITH N2 TO ITSHELEJUBA PICK UP AND DROP OFF, CONTINUE WITH N2, LEAVE N2 AND TURN LEFT TO D1867, PROCEED TO BELGRADE PICK UP AND DROOP OFF, CONTINUE WITH D1867 TO KHIPHUNYAWO PICK UP AND DROP OFF, CONTINUE WITH DL 867, LEAVE D1867 AND TURN LEFT TO DL 869 PROCEED TO KWAMASHAYA TAXI RANK AND RETURN WITH THE SAME ROUTE.		

	<b>transport</b> Department:         Transport         Province of KwaZulu-Natal		GAZETTE LGKZNG23-2019-SEP REGION: ALL
1)	Application Number: APP0106720	2)	Gazette Number: LGKZNG23-2019-SEP
3)	Applicant: MJ NKOSI ID NO. 5702025554086 Association: IKHWEZI LOCAL AND LONG DISTANCE TA	4)	Applicant Address: PO BOX 673 PONGOLA
			3170
5)	Existing Licence Holder: NOT APPLICABLE ID NO. NOT APPLICABLE	6)	Existing Licence Holder Address: NOT APPLICABLE
7)	Type of application: ADD AUTHORISATIONS/ROUTES	8)	Operating Licence Number: LGKZN0803000558
9)	Vehicle Type: MINIBUS	10)	1 X 15 (SEATED) + 0 (STANDING)
11)	Region: ZULULAND		
12.1	KZNNRCBC601NS122779 - PONGOLA TO PONGOLA (NTUMBANE) DESCRIPTION: PONGOLA TO PONGOLA (NTUMBANE) FROM PONGOL DROP OFF, PROCEED WITH N2 TO KWALUBISI PICK UP AND DROP O N2 TO ITSHELEJUBA PICK UP AND DROOP OFF, CONTINUE WITH N2 DROOP OFF, CONTINUE WITH D1867 TO KHIPHUNYAWO PICK UP ANI PROCEED TO KWAMASHAYA TAXI RANK AND RETURN WITH THE SAT	FF, PROCEED \ , LEAVE N2 AN D DROP OFF, C	WITH N2 TO GODLWAYO PICK UP AND DROP OFF, PROCEED WITH D TURN LEFT TO D1867, PROCEED TO BELGRADE PICK UP AND

	transport Department: Transport Province of KwaZulu-Natal		GAZETTE LGKZNG23-2019-SEP REGION: ALL
1)	Application Number: APP0106723	2)	Gazette Number: LGKZNG23-2019-SEP
3)	Applicant: MJ NKOSI ID NO. 5702025554086 Association: IKHWEZI LOCAL AND LONG DISTANCE TA	4)	Applicant Address: PO BOX 673 PONGOLA
			3170
5)	Existing Licence Holder: NOT APPLICABLE ID NO. NOT APPLICABLE	6)	Existing Licence Holder Address: NOT APPLICABLE
7)	Type of application: ADD AUTHORISATIONS/ROUTES	8)	Operating Licence Number: LGKZN0803000429
9)	Vehicle Type: MINIBUS	10)	1 X 15 (SEATED) + 0 (STANDING)
11)	Region: ZULULAND		
12.1	KZNNRCBC601NS122779 - PONGOLA TO PONGOLA (NTUMBANE) DESCRIPTION: PONGOLA TO PONGOLA (NTUMBANE) FROM PONGOLA TAXI RANK, TURN RIGHT IN TO N2 AND PROCEED TO MADANYINI PICK UP AND DROP OFF, PROCEED WITH N2 TO KWALUBISI PICK UP AND DROP OFF, PROCEED WITH N2 TO GODLWAYO PICK UP AND DROP OFF, PROCEED WITH N2 TO ITSHELEJUBA PICK UP AND DROPO OFF, CONTINUE WITH N2, LEAVE N2 AND TURN LEFT TO D1867, PROCEED TO BELGRADE PICK UP AND DROOP OFF, CONTINUE WITH D1867 TO KHIPHUNYAWO PICK UP AND DROP OFF, CONTINUE WITH DL 867, LEAVE D1867 AND TURN LEFT TO DL 869 PROCEED TO KWAMASHAYA TAXI RANK AND RETURN WITH THE SAME ROUTE.		

		<b>transport</b> Department: Transport Province of KwaZulu-Natal		GAZETTE LGKZNG23-2019-SEP REGION: ALL
1)	Application Nun	nber: APP0106797	2)	Gazette Number: LGKZNG23-2019-SEP
3)	Applicant: WM N ID NO. 61021055 Association: BH		4)	Applicant Address: 55 THIRD AVENUE ASHLEY, PINETOWN KWAZULU-NATAL
				3610
5)	Existing Licence ID NO. NOT APF	e Holder: NOT APPLICABLE PLICABLE	6)	Existing Licence Holder Address: NOT APPLICABLE
7)	Type of applicat	ion: ADD AUTHORISATIONS/ROUTES	8)	Operating Licence Number: LGKZN1403001471
9)	Vehicle Type: M	INIBUS	10)	1 X 14 (SEATED) + 0 (STANDING)
11)	Region: GREAT	ER NORTH		
12.1	FROM BHOOLAS CHRIS HANI ROJ ALONG CRASSU	AD, RIGHT TO SYRINGA ROAD, PICK UP PÁSSENGER: JLA, AND TURN RIGHT TO BELLA DONNA, PICK UP PA	S, LEFT TO BEL SSENGERS, LE	) M25, PICK AND DROP, PROCEED AND TURN LEFT R102, INTO LA DONNA, PICK UP PASSENGER, RIGHT TO CRASSULLA, RETURN FT TO OTTO ROAD, PICK UP PASSENGERS, INTO JG CHAMPION AND THEN TURN RIGHT INTO BHOOLAS TAXI RANK.
12.2	KZPRERC27418	56 - BHOOLAS TO LA LUCIA		
	COAST ROAD, L		LANE, RIGHT T	ERS, LEFT AND JOIN M25, LEFT TO R102, RIGHT TO OLD NORTH O UMHLANGA ROCKS DRIVE, RIGHT TO ADDISON DRIVE, RIGHT TO IK AND RETURN ON THE SAME ROUTE.
12.3	KZPRERC27419	05 - BHOOLAS TO UMHLANGA ROCKS		
				T TO N2, RIGHT TO M41, OFF-RAMP AND TURN LEFT TO M12, INTO E, INTO TANAGER WAY TAXI RANK AND RETURN ON THE SAME
12.4	KZPRERC27419	54 - BHOOLAS TO GATEWAY		
		S TAXI RANK, RIGHT TO INDUSTRIAL PARK ROAD, LEI GATEWAY TAXI RANK AND RETURN ON THE SAME RO		T TO N2, RIGHT TO M41, OFF RAMP TO MILLENNIUM ROAD AND

		<b>transport</b> Department: Transport Province of KwaZulu-Natal		GAZETTE LGKZNG23-2019-SEP REGION: ALL
1)	Application Nun	nber: APP0106799	2)	Gazette Number: LGKZNG23-2019-SEP
3)	Applicant: NC N ID NO. 62041906 Association: BH		4)	Applicant Address: LOT 272 INANDA 4309
5)	Existing Licence ID NO. NOT APP	e Holder: NOT APPLICABLE PLICABLE	6)	Existing Licence Holder Address: NOT APPLICABLE
7)	Type of applicat	ion: ADD AUTHORISATIONS/ROUTES	8)	Operating Licence Number: LGKZN1403001897
9)	Vehicle Type: M	INIBUS	10)	1 X 16 (SEATED) + 0 (STANDING)
11)	Region: GREAT	ER NORTH		
12.1	FROM BHOOLAS CHRIS HANI ROJ ALONG CRASSU	AD, RIGHT TÓ SYRINGA ROAD, PICK UP PÁSSENGEI ILA, AND TURN RIGHT TO BELLA DONNA, PICK UP P	RS, LEFT TO BEL ASSENGERS, LE	D M25, PICK AND DROP, PROCEED AND TURN LEFT R102, INTO LA DONNA, PICK UP PASSENGER, RIGHT TO CRASSULLA, RETURN FT TO OTTO ROAD, PICK UP PASSENGERS, INTO JG CHAMPION AND THEN TURN RIGHT INTO BHOOLAS TAXI RANK.
12.2	FROM BHOOLAS COAST ROAD, L		D LANE, RIGHT T	SERS, LEFT AND JOIN M25, LEFT TO R102, RIGHT TO OLD NORTH O UMHLANGA ROCKS DRIVE, RIGHT TO ADDISON DRIVE, RIGHT TO IK AND RETURN ON THE SAME ROUTE.
12.3	FROM BHOOLAS			T TO N2, RIGHT TO M41, OFF-RAMP AND TURN LEFT TO M12, INTO E, INTO TANAGER WAY TAXI RANK AND RETURN ON THE SAME
12.4	FROM BHOOLAS	54 - BHOOLAS TO GATEWAY S TAXI RANK, RIGHT TO INDUSTRIAL PARK ROAD, LE GATEWAY TAXI RANK AND RETURN ON THE SAME F		T TO N2, RIGHT TO M41, OFF RAMP TO MILLENNIUM ROAD AND

		<b>transport</b> Department: Transport Province of KwaZulu-Natal		GAZETTE LGKZNG23-2019-SEP REGION: ALL
1)	Application Nun	nber: APP0106807	2)	Gazette Number: LGKZNG23-2019-SEP
3)	Applicant: BG D ID NO. 71032654 Association: BH		4)	Applicant Address: 41 AMBLEM PLACE LENHAM PHOENIX KWA-ZULU NATAL 4068
5)	Existing Licence ID NO. NOT APP	B Holder: NOT APPLICABLE PLICABLE	6)	Existing Licence Holder Address: NOT APPLICABLE
7)	Type of applicat	ion: ADD AUTHORISATIONS/ROUTES	8)	Operating Licence Number: LGKZN1403001065
9)	Vehicle Type: M	INIBUS	10)	1 X 15 (SEATED) + 0 (STANDING)
11)	Region: GREAT	ER NORTH		
12.1	FROM BHOOLAS CHRIS HANI ROJ ALONG CRASSU	AD, RIGHT TÓ SYRINGA ROAD, PICK UP PÁSSENGE ILA, AND TURN RIGHT TO BELLA DONNA, PICK UP F	RS, LEFT TO BEL PASSENGERS, LE	) M25, PICK AND DROP, PROCEED AND TURN LEFT R102, INTO LA DONNA, PICK UP PASSENGER, RIGHT TO CRASSULLA, RETURN FT TO OTTO ROAD, PICK UP PASSENGERS, INTO JG CHAMPION AND THEN TURN RIGHT INTO BHOOLAS TAXI RANK.
12.2	FROM BHOOLAS COAST ROAD, L		D LANE, RIGHT T	ERS, LEFT AND JOIN M25, LEFT TO R102, RIGHT TO OLD NORTH O UMHLANGA ROCKS DRIVE, RIGHT TO ADDISON DRIVE, RIGHT TO K AND RETURN ON THE SAME ROUTE
12.3	KZPRERC274190 FROM BHOOLAS	95 - BHOOLAS TO UMHLANGA ROCKS 3 TAXI RANK, RIGHT TO INDUSTRIAL PARK ROAD, L	EFT TO M25, LEF	T TO N2, RIGHT TO M41, OFF-RAMP AND TURN LEFT TO M12, INTO E, INTO TANAGER WAY TAXI RANK AND RETURN ON THE SAME
12.4	FROM BHOOLAS	54 - BHOOLAS TO GATEWAY 5 TAXI RANK, RIGHT TO INDUSTRIAL PARK ROAD, L GATEWAY TAXI RANK AND RETURN ON THE SAME I		T TO N2, RIGHT TO M41, OFF RAMP TO MILLENNIUM ROAD AND

		transport		GAZETTE
9		Department:		LGKZNG23-2019-SEP
5	Allowing Sur	Transport <b>Province of KwaZulu-Natal</b>		REGION: ALL
1)	Application Nun	nber: APP0106881	2)	Gazette Number: LGKZNG23-2019-SEP
3)	Applicant: MW F ID NO. 51020252 Association: VF		4)	Applicant Address: PO BOX 221 EMONDLO VRYHEID
5)	Existing Licence ID NO. NOT APF	e Holder: NOT APPLICABLE 'LICABLE	6)	3105 Existing Licence Holder Address: NOT APPLICABLE
7)	Type of applicat	ion: ADD AUTHORISATIONS/ROUTES	8)	Operating Licence Number: LGKZN0803000365
9)	Vehicle Type: M	IDIBUS	10)	1 X 22 (SEATED) + 0 (STANDING)
11)	Region: ZULULA			
12.1	FROM VRYHEID	)047699 - VRYHEID PLAZA TO PAULPIETTERSBURG. PLAZA TAXI RANK INTO STRETCH CRESCENT ROAI IT INTO PAULPIETTERSBURG TAXI RANK.		ITO R69, TURN LEFT INTO P34/4, CONTINUE WITH THE SAME ROAD
	RETURN.			
	TURN RIGHT IN	PLAZA TAXI RANK, INTO CHURCH STREET, TURN R FO PAULPIETTERSBURG TAXI RANK AND RETURN. IEY: SAME AS FORWARD JOURNEY.	IGHT INTO EMM	ET STREET, JOIN R33, CONTINUE WITH THE SAME ROAD AND
12.2	2100M12100HB1	0047698 - VRYHEID PLAZA TO PONGOLA		
		PLAZA TAXI RANK INTO STRETCH CRESCENT, TUR I LEFT INTO N2 AND PROCEED UNTIL REACHING PO		9, CONTINUE ALONG R69, PASS LOUWSBURG, CONTINUE ALONG INK, AND RETURN.
	R69 THEN TURN	I LEFT INTO N2 AND PROCEED UNTIL REACHING PO IEY: SAME AS FORWARD.		
12.3	R69 THEN TURN RETURN JOURN 2100M12206LS11 FROM VRYHEID PASS GINGINDL AND TURN RIGH INTO UMGENI R	I LEFT INTO N2 AND PROCEED UNTIL REACHING PO IEY: SAME AS FORWARD. 2047697 - VRYHEID PLAZA TAXI RANK TO DURBAN PLAZA TAXI RANK LEFT INTO EAST STREET INTO R OVU TILL JOIN N2 PROCEED ALONG N2, PASS BALL	NGOLA TAXI RA 34 AND CONTIN ITO THEN CONT , CONTINUE INT	INK, AND RETURN. IUE ALONG R34, PASS MELMOTH JOINING R66, PASS ESHOWE, TINUE ALONG THE COAST THEN TURN LEFT INTO UMGENI ROAD 'O NEW MARKET TURN INTO OLD FORT ROAD THEN TURN LEFT
	R69 THEN TURN RETURN JOURN 2100M12206LS11 FROM VRYHEID PASS GINGINDL AND TURN RIGH INTO UMGENI R RETURN JOURN	I LEFT INTO N2 AND PROCEED UNTIL REACHING PO IEY: SAME AS FORWARD. 0047697 - VRYHEID PLAZA TAXI RANK TO DURBAN PLAZA TAXI RANK LEFT INTO EAST STREET INTO R OVU TILL JOIN N2 PROCEED ALONG N2, PASS BALL IT INTO LEOPARD STREET THEN JOIN BEREA ROAD OAD AGAIN INTO NEW DURBAN STATION TAXI RANK	NGOLA TAXI RA 34 AND CONTIN ITO THEN CONT , CONTINUE INT , CONTINUE INT , AND RETURN.	INK, AND RETURN. IUE ALONG R34, PASS MELMOTH JOINING R66, PASS ESHOWE, TINUE ALONG THE COAST THEN TURN LEFT INTO UMGENI ROAD 'O NEW MARKET TURN INTO OLD FORT ROAD THEN TURN LEFT
	R69 THEN TURN RETURN JOURN 2100M12206LS1 FROM VRYHEID PASS GINGINDL AND TURN RIGH INTO UMGENI R RETURN JOURN 2100M121005B1 FROM VRYHEID ROAD, PASS ME	I LEFT INTO N2 AND PROCEED UNTIL REACHING PO IEY: SAME AS FORWARD. 2047697 - VRYHEID PLAZA TAXI RANK TO DURBAN PLAZA TAXI RANK LEFT INTO EAST STREET INTO R OVU TILL JOIN N2 PROCEED ALONG N2, PASS BALL IT INTO LEOPARD STREET THEN JOIN BEREA ROAD OAD GASINI INTO NEW DURBAN STATION TAXI RANK IEY: SAME AS FORWARD JOURNEY 20047696 - VRYHEID PLAZA TAXI RANK TO EMPANGE PLAZA TAXI RANK IN VRYHEID INTO STRETCH CRE	NGOLA TAXI RA 34 AND CONTIN ITO THEN CONT , CONTINUE INT ( AND RETURN. NI SCENT, TURN L	INK, AND RETURN. IUE ALONG R34, PASS MELMOTH JOINING R66, PASS ESHOWE, TINUE ALONG THE COAST THEN TURN LEFT INTO UMGENI ROAD 'O NEW MARKET TURN INTO OLD FORT ROAD THEN TURN LEFT
12.4	R69 THEN TURN RETURN JOURN 2100M12206LS11 PASS GINGINDL AND TURN RIGH INTO UMGENI R RETURN JOURN 2100M121005B11 FROM VRYHEID ROAD, PASS ME RETURN JOURN 2100M12206YW1	I LEFT INTO N2 AND PROCEED UNTIL REACHING PO IEY: SAME AS FORWARD. 2047697 - VRYHEID PLAZA TAXI RANK TO DURBAN PLAZA TAXI RANK LEFT INTO EAST STREET INTO R OVU TILL JOIN N2 PROCEED ALONG N2, PASS BALL IT INTO LEOPARD STREET THEN JOIN BEREA ROAD OAD AGAIN INTO NEW DURBAN STATION TAXI RANK IEY: SAME AS FORWARD JOURNEY 20047696 - VRYHEID PLAZA TAXI RANK TO EMPANGE PLAZA TAXI RANK IN VRYHEID INTO STRETCH CRE LIMOTH TURN LEFT TO NKWALINI, CONTINUE THE S IEY: SAME AS FORWARD JOURNEY. 20047695 - VRYHEID PLAZA TAXI RANK TO MAHLABA	NGOLA TAXI RA 34 AND CONTIN ITO THEN CONT , CONTINUE INT ( AND RETURN. NI SCENT, TURN L SAME ROAD AND	INK, AND RETURN.
12.3 12.4 12.5	R69 THEN TURN RETURN JOURN 2100M12206LS11 FROM VRYHEID PASS GINGINDL AND TURN RIGH INTO UMGENI R RETURN JOURN 2100M121005B11 FROM VRYHEID ROAD, PASS ME RETURN JOURN 2100M12206YW1 FROM PLAZA TA TURN RIGHT INT	I LEFT INTO N2 AND PROCEED UNTIL REACHING PO IEY: SAME AS FORWARD. 0047697 - VRYHEID PLAZA TAXI RANK TO DURBAN PLAZA TAXI RANK LEFT INTO EAST STREET INTO R OVU TILL JOIN N2 PROCEED ALONG N2, PASS BAIL IT INTO LEOPARD STREET THEN JOIN BEREA ROAD OAD AGAIN INTO NEW DURBAN STATION TAXI RANK IEY: SAME AS FORWARD JOURNEY 0047696 - VRYHEID PLAZA TAXI RANK TO EMPANGE PLAZA TAXI RANK IN VRYHEID INTO STRETCH CRE ELMOTH TURN LEFT TO NKWALINI, CONTINUE THE S IEY: SAME AS FORWARD JOURNEY. 10047695 - VRYHEID PLAZA TAXI RANK TO MAHLABA IXI RANK INTO CHURCH STREET, INTO R34 CONTINI TO MAHLABATHINI THEN PROCEED TO MASHONA TA	NGOLA TAXI RA 34 AND CONTIN ITO THEN CONT , CONTINUE INT , CONTINUE INT , CONTINUE INT , CONTINUE INT , CONTINUE INT , CONTINUE INT , THINI UE WITH THE SA AXI RANK AND F	INK, AND RETURN. IUE ALONG R34, PASS MELMOTH JOINING R66, PASS ESHOWE, TINUE ALONG THE COAST THEN TURN LEFT INTO UMGENI ROAD TO NEW MARKET TURN INTO OLD FORT ROAD THEN TURN LEFT EFT INTO EAST STREET INTO R34 AND CONTINUE WITH THE SAME D TURN RIGHT INTO EMPANGENI TAXI RANK AND RETURN. AME ROAD TURN LEFT INTO R66 AND CONTINUE WITH R66, THEN
12.4	R69 THEN TURN RETURN JOURN 2100M12206LS10 FROM VRYHEID PASS GINGINDL AND TURN RIGH INTO UMGENI R RETURN JOURN 2100M121005B10 FROM VRYHEID ROAD, PASS ME RETURN JOURN 2100M12206YW1 FROM PLAZA TA TURN RIGHT INT 2100M12100F510	I LEFT INTO N2 AND PROCEED UNTIL REACHING PO IEY: SAME AS FORWARD. 0047697 - VRYHEID PLAZA TAXI RANK TO DURBAN PLAZA TAXI RANK LEFT INTO EAST STREET INTO R OVU TILL JOIN N2 PROCEED ALONG N2, PASS BALL TINTO LEOPARD STREET THEN JOIN BEREA ROAD OAD AGAIN INTO NEW DURBAN STATION TAXI RANK INTO NEOPARD STREET THEN JOIN BEREA ROAD 0447696 - VRYHEID PLAZA TAXI RANK TO EMPANGE PLAZA TAXI RANK IN VRYHEID INTO STRETCH CRE ELMOTH TURN LEFT TO NKWALINI, CONTINUE THE S IEY: SAME AS FORWARD JOURNEY. 10047695 - VRYHEID PLAZA TAXI RANK TO MAHLABA XI RANK INTO CHURCH STREET, INTO R34 CONTINI TO MAHLABATHINI THEN PROCEED TO MASHONA TI 10047694 - VRYHEID PLAZA TAXI RANK TO NEWCAST	NGOLA TAXI RA 34 AND CONTIN ITO THEN CONT , CONTINUE INT , CONTINU	INK, AND RETURN. IUE ALONG R34, PASS MELMOTH JOINING R66, PASS ESHOWE, TINUE ALONG THE COAST THEN TURN LEFT INTO UMGENI ROAD TO NEW MARKET TURN INTO OLD FORT ROAD THEN TURN LEFT EFT INTO EAST STREET INTO R34 AND CONTINUE WITH THE SAME D TURN RIGHT INTO EMPANGENI TAXI RANK AND RETURN. AME ROAD TURN LEFT INTO R66 AND CONTINUE WITH R66, THEN TURN USING THE SAME ROUTE
12.4	R69 THEN TURN         RETURN JOURN         2100M12206LS11         FROM VRYHEID         PASS GINGINDL         AND TURN RIGH         INTO UMGENI R         RETURN JOURN         2100M121005B1         FROM VRYHEID         ROAD, PASS ME         RETURN JOURN         2100M121005B1         FROM VRYHEID         ROAD, PASS ME         RETURN JOURN         2100M12206YW1         FROM PLAZA TA         TURN RIGHT INT         2100M12100F510         FROM VRYHEID         RIGHT AND JOIN	I LEFT INTO N2 AND PROCEED UNTIL REACHING PO IEY: SAME AS FORWARD. D047697 - VRYHEID PLAZA TAXI RANK TO DURBAN PLAZA TAXI RANK LEFT INTO EAST STREET INTO R OVU TILL JOIN N2 PROCEED ALONG N2, PASS BALL TI NITO LEOPARD STREET THEN JOIN BEREA ROAD OAD AGAIN INTO NEW DUBBAN STATION TAXI RANK IEY: SAME AS FORWARD JOURNEY D047696 - VRYHEID PLAZA TAXI RANK TO EMPANGE PLAZA TAXI RANK IN VRYHEID INTO STRETCH CRE ELMOTH TURN LEFT TO NKWALINI, CONTINUE THE S IEY: SAME AS FORWARD JOURNEY. D047695 - VRYHEID PLAZA TAXI RANK TO MAHLABA ISY SAME AS FORWARD JOURNEY. D047695 - VRYHEID PLAZA TAXI RANK TO MAHLABA IXI RANK INTO CHURCH STREET, INTO R34 CONTINI TO MAHLABATHINI THEN PROCEED TO MASHONA T, D047694 - VRYHEID PLAZA TAXI RANK TO NEWCAST TAXI RANK INTO CHURCH STREET, INTO R33 TURN ING ALLEN STREET, PROCEED INTO NEWCASTLE T	NGOLA TAXI RA 34 AND CONTIN ITO THEN CONT , CONTINUE INT ( AND RETURN. NI SCENT, TURN L AME ROAD ANE THINI JE WITH THE S/ AXI RANK AND F LE. RIGHT AT BLOC	INK, AND RETURN.
12.4 12.5 12.6	R69 THEN TURN RETURN JOURN 2100M12206LS11 FROM VRYHEID PASS GINGINDL AND TURN RIGH INTO UMGENI R RETURN JOURN 2100M121005B11 FROM VRYHEID ROAD, PASS ME RETURN JOURN 2100M12206YW1 FROM PLAZA TA TURN RIGHT INT 2100M12100F510 FROM VRYHEID RIGHT AND JOIN RETURN JOURN	I LEFT INTO N2 AND PROCEED UNTIL REACHING PO IEY: SAME AS FORWARD. 20047697 - VRYHEID PLAZA TAXI RANK TO DURBAN PLAZA TAXI RANK LEFT INTO EAST STREET INTO R OVU TILL JOIN N2 PROCEED ALONG N2, PASS BALL OAD AGAIN INTO NEW DURBAN STATION TAXI RANK IEY: SAME AS FORWARD JOURNEY 20047696 - VRYHEID PLAZA TAXI RANK TO EMPANGE PLAZA TAXI RANK IN VRYHEID INTO STRETCH CRE EMOTH TURN LEFT TO NKWALINI, CONTINUE THE S IEY: SAME AS FORWARD JOURNEY. 20047695 - VRYHEID PLAZA TAXI RANK TO MAHLABA XI RANK INTO CHURCH STREET, INTO R34 CONTINI TO MAHLABATHINI THEN PROCEED TO MASHONA T, 20047694 - VRYHEID PLAZA TAXI RANK TO NEWCAST TAXI RANK INTO CHURCH STREET, INTO R34 CONTINI TAXI RANK INTO CHURCH STREET, INTO R34 CONTINI TAXI RANK INTO CHURCH STREET, INTO R34 CONTINI TAXI RANK INTO CHURCH STREET, INTO R33 TURN UNG ALLEN STREET, PROCEED INTO NEWCASTLE T INTO ALLEN STREET, PROCEED INTO NEWCASTLE T	NGOLA TAXI RA 34 AND CONTIN ITO THEN CONT , CONTINUE INT ( AND RETURN. NI SCENT, TURN L AME ROAD ANE THINI JE WITH THE S/ AXI RANK AND F LE. RIGHT AT BLOC	INK, AND RETURN.
12.4 12.5 12.6	R69 THEN TURN         RETURN JOURN         2100M12206LS11         FROM VRYHEID         PASS GINGINDL         AND TURN RIGH         INTO UMGENI R         RETURN JOURN         2100M121005B11         FROM VRYHEID         ROAD, PASS ME         RETURN JOURN         2100M12206YW1         FROM VRYHEID         ROM 12206YW1         FROM PLAZA TA         TURN RIGHT INT         2100M12100F510         FROM VRYHEID         RIGHT AND JOIN         RETURN JOURN         2100M121004P11         FROM VRYHEID	I LEFT INTO N2 AND PROCEED UNTIL REACHING PO IEY: SAME AS FORWARD. 0047697 - VRYHEID PLAZA TAXI RANK TO DURBAN PLAZA TAXI RANK LEFT INTO EAST STREET INTO R OVU TILL JOIN N2 PROCEED ALONG N2, PASS BALL TINTO LEOPARD STREET THEN JOIN BEREA ROAD OAD AGAIN INTO NEW DURBAN STATION TAXI RANK IEY: SAME AS FORWARD JOURNEY 0047696 - VRYHEID PLAZA TAXI RANK TO EMPANGE PLAZA TAXI RANK IN VRYHEID INTO STRETCH CRE LIMOTH TURN LEFT TO NKWALINI, CONTINUE THE S IEY: SAME AS FORWARD JOURNEY. 10047695 - VRYHEID PLAZA TAXI RANK TO MAHLABA XI RANK INTO CHURCH STREET, INTO R34 CONTINI TO MAHLABATHINI THEN PROCEED TO MASHONA TI 0047694 - VRYHEID PLAZA TAXI RANK TO NEWCAST TAXI RANK INTO CHURCH STREET, INTO R33 TURN JING ALLEN STREET, PROCEED INTO NEWCASTLE T ING ALLEN STREET, PROCEED INTO NEWCASTLE T IEY: SAME AS FORWARD JOURNEY.	NGOLA TAXI RA 34 AND CONTIN ITO THEN CONT , CONTINUE INT ( AND RETURN. NI SCENT, TURN L SCENT, SCENT, SCENT	INK, AND RETURN.
12.4 12.5 12.6	R69 THEN TURN         RETURN JOURN         2100M12206LS11         FROM VRYHEID         PASS GINGINDL         AND TURN RIGH         INTO UMGENI R         RETURN JOURN         2100M121005B1         FROM VRYHEID         ROAD, PASS ME         2100M121005B1         FROM VRYHEID         ROAD, PASS ME         2100M12206YW1         FROM PLAZA TA         TURN RIGHT INT         2100M12100F510         FROM VRYHEID         RIGHT AND JOIN         RETURN JOURN         2100M121004P10         RETURN JOURN         2100M121004P11         FROM VRYHEID         RIGHT AND JOIN         RETURN JOURN         2100M121004P11	I LEFT INTO N2 AND PROCEED UNTIL REACHING PO IEY: SAME AS FORWARD. 20047697 - VRYHEID PLAZA TAXI RANK TO DURBAN PLAZA TAXI RANK LEFT INTO EAST STREET INTO R OVU TILL JOIN N2 PROCEED ALONG N2, PASS BALL IT INTO LEOPARD STREET THEN JOIN BEREA ROAD OAD AGAIN INTO NEW DURBAN STATION TAXI RANK IEY: SAME AS FORWARD JOURNEY 20047696 - VRYHEID PLAZA TAXI RANK TO EMPANGE PLAZA TAXI RANK IN VRYHEID INTO STRETCH CRE SLMOTH TURN LEFT TO NKWALINI, CONTINUE THE S IEY: SAME AS FORWARD JOURNEY. 20047695 - VRYHEID PLAZA TAXI RANK TO MAHLABA ISY: SAME AS FORWARD JOURNEY. 20047695 - VRYHEID PLAZA TAXI RANK TO MAHLABA ISY SAME AS FORWARD JOURNEY. 20047694 - VRYHEID PLAZA TAXI RANK TO MAHLABA INTO CHURCH STREET, INTO R34 CONTINI TO MAHLABATHINI THEN PROCEED TO MASHONA TJ 20047694 - VRYHEID PLAZA TAXI RANK TO NEWCAST TAXI RANK INTO CHURCH STREET, INTO R33 TURN ING ALLEN STREET, PROCEED INTO NEWCASTLE T IEY: SAME AS FORWARD JOURNEY. 20047700 - VRYHEID PLAZA TAXI RANK TO DUNDEE. PLAZA TAXI RANK, TURN RIGHT INTO CHURCH STRE	NGOLA TAXI RA 34 AND CONTIN ITO THEN CONT , CONTINUE INT ( AND RETURN. NI SCENT, TURN L SCENT, SCENT, SCENT	INK, AND RETURN.
12.4	R69 THEN TURN         RETURN JOURN         2100M12206LS11         FROM VRYHEID         PASS GINGINDL         AND TURN RIGH         INTO UMGENI R         RETURN JOURN         2100M121005B1         FROM VRYHEID         ROAD, PASS ME         RETURN JOURN         2100M121005B1         FROM VRYHEID         ROAD, PASS ME         RETURN JOURN         2100M12206YW1         FROM PLAZA TA         TURN RIGHT INT         2100M12100F510         FROM VRYHEID         RIGHT AND JOIN         RETURN JOURN         2100M121004P10         FROM VRYHEID         RETURN JOURN         2100M121004P10         FROM VRYHEID         ALONG R33, TUI         RETURN JOURN	I LEFT INTO N2 AND PROCEED UNTIL REACHING PO IEY: SAME AS FORWARD. 20047697 - VRYHEID PLAZA TAXI RANK TO DURBAN PLAZA TAXI RANK LEFT INTO EAST STREET INTO R OVU TILL JOIN N2 PROCEED ALONG N2, PASS BALL TINTO LEOPARD STREET THEN JOIN BEREA ROAD OAD AGAIN INTO NEW DURBAN STATION TAXI RANK IEY: SAME AS FORWARD JOURNEY 20047696 - VRYHEID PLAZA TAXI RANK TO EMPANGE PLAZA TAXI RANK IN VRYHEID INTO STRETCH CRE LIMOTH TURN LEFT TO NKWALINI, CONTINUE THE S IEY: SAME AS FORWARD JOURNEY. 20047695 - VRYHEID PLAZA TAXI RANK TO MAHLABA XI RANK INTO CHURCH STREET, INTO R34 CONTINI TO MAHLABATHINI THEN PROCEED TO MASHONA T. 20047694 - VRYHEID PLAZA TAXI RANK TO NEWCAST TAXI RANK INTO CHURCH STREET, INTO R33 TURN NING ALLEN STREET, PROCEED INTO NEWCASTLE T IEY: SAME AS FORWARD JOURNEY. 20047700 - VRYHEID PLAZA TAXI RANK TO DUNDEE. PLAZA TAXI RANK, TURN RIGHT INTO CHURCH STRE REY: SAME AS FORWARD JOURNEY.	ANGOLA TAXI RA 34 AND CONTIN ITO THEN CONT , CONTINUE INT , CONTINUE INT , CONTINUE INT , CONTINUE INT , CAND RETURN. NI SCENT, TURN L SCENT, TURN	INK, AND RETURN.

		<b>transport</b> Department: Transport <b>Province of KwaZulu-Natal</b>		GAZETTE LGKZNG23-2019-SEP REGION: ALL
1)	Application Nun	nber: APP0106911	2)	Gazette Number: LGKZNG23-2019-SEP
3)	Applicant: M XU ID NO. 42042053 Association: VR		4)	Applicant Address: P O BOX 1548 VRYHEID KWAZULU NATAL
				3100
5)	Existing Licence ID NO. NOT APP	Holder: NOT APPLICABLE	6)	Existing Licence Holder Address: NOT APPLICABLE
7)	Type of applicat	ion: ADD AUTHORISATIONS/ROUTES	8)	Operating Licence Number: LGKZN0803000373
9)	Vehicle Type: M	INIBUS	10)	1 X 15 (SEATED) + 0 (STANDING)
11)	Region: ZULULA	ND		
	PASS GINGINDL AND TURN RIGH INTO UMGENI R	OVU TILL JOIN N2 PROCEED ALONG N2, PASS BALLI	TO THEN CONT CONTINUE INT	JE ALONG R34, PASS MELMOTH JOINING R66, PASS ESHOWE, INUE ALONG THE COAST THEN TURN LEFT INTO UMGENI ROAD O NEW MARKET TURN INTO OLD FORT ROAD THEN TURN LEFT
12.2	2100M121005B10	0047696 - VRYHEID PLAZA TAXI RANK TO EMPANGEI	NI	
	ROAD, PASS ME	PLAZA TAXI RANK IN VRYHEID INTO STRETCH CRES LMOTH TURN LEFT TO NKWALINI, CONTINUE THE S. IEY: SAME AS FORWARD JOURNEY.	SCENT, TURN LE AME ROAD AND	EFT INTO EAST STREET INTO R34 AND CONTINUE WITH THE SAME TURN RIGHT INTO EMPANGENI TAXI RANK AND RETURN.
12.3	2100M12206YW1	0047695 - VRYHEID PLAZA TAXI RANK TO MAHLABA	THINI	
		XI RANK INTO CHURCH STREET, INTO R34 CONTINU TO MAHLABATHINI THEN PROCEED TO MASHONA TA		ME ROAD TURN LEFT INTO R66 AND CONTINUE WITH R66, THEN ETURN USING THE SAME ROUTE
12.4	2100M12100HB1	0047698 - VRYHEID PLAZA TO PONGOLA		
		PLAZA TAXI RANK INTO STRETCH CRESCENT, TURI LEFT INTO N2 AND PROCEED UNTIL REACHING POI		9, CONTINUE ALONG R69, PASS LOUWSBURG, CONTINUE ALONG NK, AND RETURN.
	RETURN JOURN	EY: SAME AS FORWARD.		
12.5	2207J52100FK10	047693 - VRYHEID PLAZA TAXI RANK TO NONGOMA		
				TO R66, CONTINUE WITH THE SAME ROAD, TURN RIGHT INTO IG R66 INTO NONGOMA TAXI RANK AND RETURN USING THE SAME

	transport Department: Transport Province of KwaZulu-Natal		GAZETTE LGKZNG23-2019-SEP REGION: ALL
1)	Application Number: APP0106966	2)	Gazette Number: LGKZNG23-2019-SEP
3)	Applicant: BH NKOSI ID NO. 5801075484085 Association: IKHWEZI LOCAL AND LONG DISTANCE TA	4)	Applicant Address: PO BOX 1124 PONGOLA
			3170
5)	Existing Licence Holder: NOT APPLICABLE ID NO. NOT APPLICABLE	6)	Existing Licence Holder Address: NOT APPLICABLE
7)	Type of application: ADD AUTHORISATIONS/ROUTES	8)	Operating Licence Number: LGKZN0803000970
9)	Vehicle Type: MINIBUS	10)	1 X 15 (SEATED) + 0 (STANDING)
11)	Region: ZULULAND		
12.1	KZNNRCBC601NS122779 - PONGOLA TO PONGOLA (NTUMBANE) DESCRIPTION: PONGOLA TO PONGOLA (NTUMBANE) FROM PONGOL DROP OFF, PROCEED WITH N2 TO KWALUBISI PICK UP AND DROP O N2 TO ITSHELEJUBA PICK UP AND DROOP OFF, CONTINUE WITH N2 DROOP OFF, CONTINUE WITH D1867 TO KHIPHUNYAWO PICK UP ANI PROCEED TO KWAMASHAYA TAXI RANK AND RETURN WITH THE SAM	FF, PROCEED V , LEAVE N2 AN D DROP OFF, C	WITH N2 TO GODLWAYO PICK UP AND DROP OFF, PROCEED WITH D TURN LEFT TO D1867, PROCEED TO BELGRADE PICK UP AND

	transport Department: Transport Province of KwaZulu-Natal		GAZETTE LGKZNG23-2019-SEP REGION: ALL
1)	Application Number: APP0107930	2)	Gazette Number: LGKZNG23-2019-SEP
3)	Applicant: SN SIMELANE ID NO. 8409135861081 Association: IKHWEZI LOCAL AND LONG DISTANCE TA	4)	Applicant Address: PO BOX 1259 PONGOLA 3170
5)	Existing Licence Holder: NOT APPLICABLE ID NO. NOT APPLICABLE	6)	Existing Licence Holder Address: NOT APPLICABLE
7)	Type of application: ADD AUTHORISATIONS/ROUTES	8)	Operating Licence Number: LGKZN0803000619
9)	Vehicle Type: MINIBUS	10)	1 X 15 (SEATED) + 0 (STANDING)
11)	Region: ZULULAND		
12.1	KZNNRCBC601NS122779 - PONGOLA TO PONGOLA (NTUMBANE) DESCRIPTION: PONGOLA TO PONGOLA (NTUMBANE) FROM PONGOLA' DROP OFF, PROCEED WITH N2 TO KWALUBISI PICK UP AND DROP OFF N2 TO ITSHELEJUBA PICK UP AND DROOP OFF, CONTINUE WITH N2, L DROOP OFF, CONTINUE WITH D1867 TO KHIPHUNYAWO PICK UP AND D PROCEED TO KWAMASHAYA TAXI RANK AND RETURN WITH THE SAME	, PROCEED V EAVE N2 ANI DROP OFF, C	VITH N2 TO GODLWAYO PICK UP AND DROP OFF, PROCEED WITH D TURN LEFT TO D1867, PROCEED TO BELGRADE PICK UP AND

		<b>transport</b> Department: Transport Province of KwaZulu-Natal		GAZETTE LGKZNG23-2019-SEP REGION: ALL
1)	Application Nun	nber: APP0108449	2)	Gazette Number: LGKZNG23-2019-SEP
3)	Applicant: M BU ID NO. 57102154 Association: VR		4)	Applicant Address: P.O.BOX 1584 VRYHEID KWAZULU-NATAL
				3100
5)	Existing Licence ID NO. NOT APP	Holder: NOT APPLICABLE	6)	Existing Licence Holder Address: NOT APPLICABLE
7)	Type of applicat	ion: ADD AUTHORISATIONS/ROUTES	8)	Operating Licence Number: LGKZN0803000957
9)	Vehicle Type: M	INIBUS	10)	1 X 15 (SEATED) + 0 (STANDING)
11)	Region: ZULULA	ND		
12.1	2207J52100FK10	047693 - VRYHEID PLAZA TAXI RANK TO NONGOMA		
				TO R66, CONTINUE WITH THE SAME ROAD, TURN RIGHT INTO IG R66 INTO NONGOMA TAXI RANK AND RETURN USING THE SAME
12.2	2100M12100F510	0047694 - VRYHEID PLAZA TAXI RANK TO NEWCASTL	E.	
		TAXI RANK INTO CHURCH STREET,INTO R33 TURN F IING ALLEN STREET, PROCEED INTO NEWCASTLE T/		D RIVER, PASS UTRCHT, THEN TURN LEFT INTO R23 THEN TURN RETURN.
	RETURN JOURN	EY: SAME AS FORWARD JOURNEY.		
12.3	KZN601NS10160	- VRYHEID TO ERMELO		
	PROCEED WITH TURN LEFT TO E	R33 AND TURN LEFT INTO N2, CONTINUE WITH N2 IN	ITO PIET RETIÉ	TURN LEFT INTO P34/4 CONTINUE WITH PAULPIETERSBURGH F, CONTINUE WITH N2 INTO ERMELO, VOORTREKKER (N2) AND D TURN RIGHT, THEN TURN LEFT WITH SLUITER STREET, THEN
12.4		LPIETERSBURG PROCEED WITH R33, TURN LEFT IN		OAD TURN LEFT INTO R69 LEFT INTO P34/4 CONTINUE WITH THE JE WITH N2 TURN LEFT INTO PIET RITIEF TURN TAXI RANK AND

	<b>transport</b> Department:         Transport         Province of KwaZulu-Natal		GAZETTE LGKZNG23-2019-SEP REGION: ALL
1)	Application Number: APP0108626	2)	Gazette Number: LGKZNG23-2019-SEP
3)	Applicant: SBP NXUMALO ID NO. 7311231086087 Association: IKHWEZI LOCAL AND LONG DISTANCE TA	4)	Applicant Address: P. O. BOX 3982 PONGOLA 3170
5)	Existing Licence Holder: NOT APPLICABLE ID NO. NOT APPLICABLE	6)	Existing Licence Holder Address: NOT APPLICABLE
7)	Type of application: ADD AUTHORISATIONS/ROUTES	8)	Operating Licence Number: LGKZN0803000837
9)	Vehicle Type: MINIBUS	10)	1 X 15 (SEATED) + 0 (STANDING)
11)	Region: ZULULAND		
12.1	KZNNRCBC601NS122779 - PONGOLA TO PONGOLA (NTUMBANE) DESCRIPTION: PONGOLA TO PONGOLA (NTUMBANE) FROM PONGOL DROP OFF, PROCEED WITH N2 TO KWALUBISI PICK UP AND DROP O N2 TO ITSHELEJUBA PICK UP AND DROOP OFF, CONTINUE WITH N2 DROOP OFF, CONTINUE WITH D1867 TO KHIPHUNYAWO PICK UP AND PROCEED TO KWAMASHAYA TAXI RANK AND RETURN WITH THE SAM	FF, PROCEED \ , LEAVE N2 AN D DROP OFF, C	WITH N2 TO GODLWAYO PICK UP AND DROP OFF, PROCEED WITH D TURN LEFT TO D1867, PROCEED TO BELGRADE PICK UP AND

	transport Department: Transport Province of KwaZulu-Natal		GAZETTE LGKZNG23-2019-SEP REGION: ALL
1)	Application Number: APP0108628	2)	Gazette Number: LGKZNG23-2019-SEP
3)	Applicant: SBP NXUMALO ID NO. 7311231086087 Association: IKHWEZI LOCAL AND LONG DISTANCE TA	4)	Applicant Address: P. O. BOX 3982 PONGOLA 3170
5)	Existing Licence Holder: NOT APPLICABLE ID NO. NOT APPLICABLE	6)	Existing Licence Holder Address: NOT APPLICABLE
7)	Type of application: ADD AUTHORISATIONS/ROUTES	8)	Operating Licence Number: LGKZN0803000466
9) 11)	Vehicle Type: MIDIBUS Region: ZULULAND	10)	1 X 22 (SEATED) + 0 (STANDING)
12.1	KZNNRCBC601NS122779 - PONGOLA TO PONGOLA (NTUMBANE) DESCRIPTION: PONGOLA TO PONGOLA (NTUMBANE) FROM PONGOLA DROP OFF, PROCEED WITH N2 TO KWALUBISI PICK UP AND DROP OFF N2 TO ITSHELEJUBA PICK UP AND DROOP OFF, CONTINUE WITH N2, I DROOP OFF, CONTINUE WITH D1867 TO KHIPHUNYAWO PICK UP AND PROCEED TO KWAMASHAYA TAXI RANK AND RETURN WITH THE SAME	F, PROCEED V LEAVE N2 AN DROP OFF, C	WITH N2 TO GODLWAYO PICK UP AND DROP OFF, PROCEED WITH D TURN LEFT TO D1867, PROCEED TO BELGRADE PICK UP AND

		ransport epartment: ransport rovince of KwaZulu-Natal		GAZETTE LGKZNG23-2019-SEP REGION: ALL
1)	Application Numbe	r: APP0109794	2)	Gazette Number: LGKZNG23-2019-SEP
3)	Applicant: E BUTH ID NO. 58112303810 Association: MONE		4)	Applicant Address: P.O BOX 2176 EMONDLO 3105
5)	Existing Licence He ID NO. NOT APPLIC	older: NOT APPLICABLE ABLE	6)	Existing Licence Holder Address: NOT APPLICABLE
7)	Type of application	: ADD AUTHORISATIONS/ROUTES	8)	Operating Licence Number: LGKZN0803000040
9)	Vehicle Type: MINI	BUS	10)	1 X 15 (SEATED) + 0 (STANDING)
11)	Region: ZULULAND	)		
12.1	2207l01205GJ10052	176 - MONDLO TO JOHANNESBURG		
	P411 ROAD TO GRA SAME NATIONAL RO REFRESHMENTS, S ALBERTON TO R23 DEVILLIERS STREE	CE, TURN RIGHT TO P54 TO BLOOD RIVER, R34, PAS DAD TO CHARLESTOWN, VOLKSRUST, RIGHT TO R23 TART TO R23 GREYLING STAD TO BALFOUR TO HEID TO GERMISTON TAXI RANK, BACK TO N3, LEFT TO CC	S UTRECHT TO PEREKO ELBERG, LI OMMISSION TY SOWETO	BINSIMBI STREET, PASS MONDLO POLICE STATION, PROCEED TO (, TURN RIGHT TO N11, PROCEED TO MAJUBA PASS, ALONG THE DP, PASS PLATRAND TO STANDERTON, STOP FOR EFT TO N3 TO VOSLOORUS TAXI RANK, BACK TO N3, PASS IER STREET, JEPPE STREET, RISSIK STREET, TO ELOFF TO D, FROM BLOEMFONTEIN ROAD, PORT SHEPSTONE ROAD, BACK

	transport       Department:       Transport		GAZETTE LGKZNG23-2019-SEP
	Province of KwaZulu-Natal		REGION: ALL
I)	Application Number: APP0109840	2)	Gazette Number: LGKZNG23-2019-SEP
3)	Applicant: MA PHENYANE ID NO. 8306215674089 Association: VRYHEID TAXI ASSOCIATION	4)	Applicant Address: P O BOX 221 EMONDLO KWA-ZULU NATAL 3105
5)	Existing Licence Holder: NOT APPLICABLE ID NO. NOT APPLICABLE	6)	Existing Licence Holder Address: NOT APPLICABLE
7)	Type of application: ADD AUTHORISATIONS/ROUTES	8)	Operating Licence Number: LGKZN0803001174
9)	Vehicle Type: MINIBUS	10)	1 X 15 (SEATED) + 0 (STANDING)
1)	Region: ZULULAND		
12.1	2207J52207GY10121010 - VRYHEID TO NQUTHU.		
	FROM VRYHEID TAXI RANK INTO CHURCH STREET AND JOIN R34, P54,CONTINUE WITH THE SAME ROAD AND TURN LEFT INTO NOU		THE SAME ROAD AND TURN LEFT AT BLOOD RIVER INTO
	RETURN JOURNEY: SAME AS FORWARD JOURNEY.		
	FROM VRYHEID PLAZA TAXI RANK INTO CHURCH STREET THEN T TURN RIGHT INTO P463 CONTINUE WITH THE SAME ROAD INTO E THE SAME ROAD AND TURN LEFT INTO NQUTHU TAXI RANK.		
	RETURN JOURNEY SAME AS FORWARD JOURNEY.		
2.2	2207J52202DH10121011 - VRYHEID TO LADYSMITH FROM VRYHEID PLAZA TAXI RANK INTO CHURCH STREET AND JC PASS GLENCOE, CONTINUE WITH THE SAME ROAD AND JOIN N11		
2.3	AND RETURN USING THE SAME ROUTE 2207J52207EP10121012 - VRYHEID TO NKANDLA.		
2.0	FROM VRYHEID PLAZA TAXI RANK INTO CHURCH STREET, AND JC BLOODRIVER, CONTINUE WITH THE SAME ROAD PASS NQUTHU C WITH THE SAME ROAD UNTIL NKANDLA TAXI RANK.	DIN R34,CONTINUE ONTINUE WITH TH	WITH THE SAME ROAD AND TURN LEFT INTO P54 AT HE SAME ROAD AND TURN RIGHT INTO FORT LUWIS,CONTINUE
	RETURN JOURNEY: SAME AS FORWARD JOURNEY.		
12.4	K2PRERC2723138 - FROM VRYHEID PLAZA TAXI RANK TURN LEFT 34/4 BECOMES MARSHALK STREET, BECOMES HOOG STREET, TL LEFT TO N 2, BECOMES CHURCH STREET WHEN ENTERING PIET RETIEF TAXI RANK AND RETURN ON THE SAME ROUTE. ALTERNATIVE ROUTE FROM VRYHEID TAXI RANK TURN RIGHT TO KERK STREET, RIGHT HOOG STREET, RIGHT TO R 33, PASS PAUL PIETERSBURG, LEFT TURNU FOR TO ROUDE ON THE TAXING RETURN FOR TAXING TO FT	JRN RIGHT TO R 3 RETIEF, OFF RAM T TO EMMETT STF TO N 2, BECOMES	3, PASS PAUL PIETERSBURG, AND CONTINUE ALONG R 33, TURN P AND TURN LEFT TO BRAND STREET AND TURN RIGHT TO PIET IEET, BECOMES R 33, LEFT TO MARSHALK STREET, BECOMES CHURCH STREET WHEN ENTERING PIET RETIEF, OFF RAMP AND
12.5	TURN LEFT TO BRAND STREET, AND TURN RIGHT TO PIET RETIEF 2100M121004P10047700 - VRYHEID PLAZA TAXI RANK TO DUNDER		netonivon the same noute.
	FROM VRYHEID PLAZA TAXI RANK, TURN RIGHT INTO CHURCH ST ALONG R33, TURN RIGHT INTO DUNDEE TAXI RANK AND RETURN		ALONG CHURCH STREET, JOIN R34 BECOMING R33, INTO AND
	RETURN JOURNEY: SAME AS FORWARD JOURNEY.		
2.6	2100M121005B10047696 - VRYHEID PLAZA TAXI RANK TO EMPANG FROM VRYHEID PLAZA TAXI RANK IN VRYHEID INTO STRETCH CR ROAD, PASS MELMOTH TURN LEFT TO NKWALINI, CONTINUE THE	ESCENT, TURN LI	
	RETURN JOURNEY: SAME AS FORWARD JOURNEY.		
12.7	2100M12206YW10047695 - VRYHEID PLAZA TAXI RANK TO MAHLAE FROM PLAZA TAXI RANK INTO CHURCH STREET, INTO R34 CONTI	NUE WITH THE SA	
12.8	TURN RIGHT INTO MAHLABATHINI THEN PROCEED TO MASHONA 2207J52100FK10047693 - VRYHEID PLAZA TAXI RANK TO NONGOM		ETURN USING THE SAME ROUTE
	FROM VRYHEID PLAZA TAXI RANK INTO STRETCH CRESCENT RO R618, PASS NGOME POLICE STATION THEN TURN RIGHT INTO R6 ROUTE	AD, TURN LEFT IN	TO R66, CONTINUE WITH THE SAME ROAD, TURN RIGHT INTO NG R66 INTO NONGOMA TAXI RANK AND RETURN USING THE SAM
2.9	2100M12206LS10047697 - VRYHEID PLAZA TAXI RANK TO DURBAN		
	FROM VRYHEID PLAZA TAXI RANK LEFT INTO EAST STREET INTO PASS GINGINDLOVU TILL JOIN N2 PROCEED ALONG N2, PASS BAI AND TURN RIGHT INTO LEOPARD STREET THEN JOIN BEREA ROA INTO UMGENI ROAD AGAIN INTO NEW DURBAN STATION TAXI RAI RETURN JOURNEY: SAME AS FORWARD JOURNEY	LITO THEN CONT D, CONTINUE INT	INUE ALONG THE COAST THEN TURN LEFT INTO UMGENI ROAD
2.10	2100M12100F510047694 - VRYHEID PLAZA TAXI RANK TO NEWCAS	STLE.	
	FROM VRYHEID TAXI RANK INTO CHURCH STREET,INTO R33 TUR RIGHT AND JOINING ALLEN STREET, PROCEED INTO NEWCASTLE		
	RIGHT AND JOINING ALLEN STREET, PROCEED INTO NEWCASTLE		RETORN.

		<b>transport</b> Department: Transport Province of KwaZulu-Natal	GAZETTE LGKZNG23-2019-SEP REGION: ALL
12.11	FROM VRYHEID R69 THEN TURN	0047698 - VRYHEID PLAZA TO PONGOLA PLAZA TAXI RANK INTO STRETCH CRESCENT, TURN LE I LEFT INTO N2 AND PROCEED UNTIL REACHING PONGC IEY: SAME AS FORWARD.	FT INTO R69, CONTINUE ALONG R69, PASS LOUWSBURG, CONTINUE ALONG LA TAXI RANK, AND RETURN.
12.12	FROM VRYHEID PROCEED WITH TURN LEFT TO E	R33 AND TURN LEFT INTO N2, CONTINUE WITH N2 INTO	" INTO R69, TURN LEFT INTO P34/4 CONTINUE WITH PAULPIETERSBURGH PIET RETIEF, CONTINUE WITH N2 INTO ERMELO, VOORTREKKER (N2) AND STREET AND TURN RIGHT, THEN TURN LEFT WITH SLUITER STREET, THEN

		<b>transport</b> Department: Transport Province of KwaZulu-Natal		GAZETTE LGKZNG23-2019-SEP REGION: ALL
1)	Application Nun	nber: APP0109846	2)	Gazette Number: LGKZNG23-2019-SEP
3)	Applicant: BE M ID NO. 62102854 Association: MC		4)	Applicant Address: PO BOX 2023 EMONDLO KWAZULU-NATAL
5)	Existing Licence ID NO. NOT APF	e Holder: NOT APPLICABLE PLICABLE	6)	3105 Existing Licence Holder Address: NOT APPLICABLE
7)	Type of applicat	ion: ADD AUTHORISATIONS/ROUTES	8)	Operating Licence Number: LGKZN0803000731
9)	Vehicle Type: M	INIBUS	10)	1 X 14 (SEATED) + 0 (STANDING)
11)	Region: ZULULA	AND		
12.1	STARTING POIN P411 ROAD TO ( SAME NATIONAI REFRESHMENT ALBERTON TO F DEVILLIERS STF	GRACE, TURN RIGHT TO P54 TO BLOOD RIVER, R34, PASS L ROAD TO CHARLESTOWN, VOLKSRUST, RIGHT TO R23 S, START TO R23 GREYLING STAD TO BALFOUR TO HEIDE 123 TO GERMISTON TAXI RANK, BACK TO N3, LEFT TO COI	UTRECH O PEREK LBERG, L MMISSION Y SOWET	BINSIMBI STREET, PASS MONDLO POLICE STATION, PROCEED TO T, TURN RIGHT TO N11, PROCEED TO MAJUBA PASS, ALONG THE OP, PASS PLATRAND TO STANDERTON, STOP FOR EFT TO N3 TO VOSLOORUS TAXI RANK, BACK TO N3, PASS IER STREET, JEPPE STREET, RISSIK STREET, TO ELOFF TO D, FROM BLOEMFONTEIN ROAD, PORT SHEPSTONE ROAD, BACK

		<b>transport</b> Department: Transport Province of KwaZulu-Natal		GAZETTE LGKZNG23-2019-SEP REGION: ALL
1)	Application Nun	nber: APP0109851	2)	Gazette Number: LGKZNG23-2019-SEP
3)	Applicant: MH K ID NO. 55120952 Association: MC		4)	Applicant Address: PO BOX2166 EMONDLO KWAZULU-NATAL
5)	Existing Licence ID NO. NOT APF	<b>9 Holder:</b> NOT APPLICABLE PLICABLE	6)	3105 Existing Licence Holder Address: NOT APPLICABLE
7)	Type of applicat	ion: ADD AUTHORISATIONS/ROUTES	8)	Operating Licence Number: LGKZN0803000980
9)	Vehicle Type: M	INIBUS	10)	1 X 15 (SEATED) + 0 (STANDING)
11)	Region: ZULULA	ND		
12.1	STARTING POIN P411 ROAD TO ( SAME NATIONAI REFRESHMENTS ALBERTON TO F DEVILLIERS STF	GRACE, TURN RIGHT TO P54 TO BLOOD RIVER, R34, PASS ROAD TO CHARLESTOWN, VOLKSRUST, RIGHT TO R23 TO S, START TO R23 GREYLING STAD TO BALFOUR TO HEIDEI 23 TO GERMISTON TAXI RANK, BACK TO N3, LEFT TO CON	UTRECH O PEREK LBERG, L MMISSION SOWET	BINSIMBI STREET, PASS MONDLO POLICE STATION, PROCEED TO I, TURN RIGHT TO N11, PROCEED TO MAJUBA PASS, ALONG THE OP, PASS PLATRAND TO STANDERTON, STOP FOR EFT TO NS TO VOSLOORUS TAXI RANK, BACK TO N3, PASS IER STREET, JEPPE STREET, RISSIK STREET, TO ELOFF TO D, FROM BLOEMFONTEIN ROAD, PORT SHEPSTONE ROAD, BACK

		<b>transport</b> Department: Transport Province of KwaZulu-Natal		GAZETTE LGKZNG23-2019-SEP REGION: ALL
1)	Application Nun	nber: APP0109852	2)	Gazette Number: LGKZNG23-2019-SEP
3)	Applicant: BE M ID NO. 62102854 Association: MO		4)	Applicant Address: PO BOX 2023 EMONDLO KWAZULU-NATAL
5)	Existing Licence ID NO. NOT APF	e Holder: NOT APPLICABLE PLICABLE	6)	3105 Existing Licence Holder Address: NOT APPLICABLE
7)	Type of applicat	ion: ADD AUTHORISATIONS/ROUTES	8)	Operating Licence Number: LGKZN0803000607
9)	Vehicle Type: M	INIBUS	10)	1 X 15 (SEATED) + 0 (STANDING)
11)	Region: ZULULA	AND		
12.1	STARTING POIN P411 ROAD TO ( SAME NATIONAI REFRESHMENT ALBERTON TO F DEVILLIERS STF	GRACE, TURN RIGHT TO P54 TO BLOOD RIVER, R34, PASS L ROAD TO CHARLESTOWN, VOLKSRUST, RIGHT TO R23 S, START TO R23 GREYLING STAD TO BALFOUR TO HEIDE 123 TO GERMISTON TAXI RANK, BACK TO N3, LEFT TO COI	UTRECH O PEREK LBERG, L MMISSION Y SOWET	BINSIMBI STREET, PASS MONDLO POLICE STATION, PROCEED TO T, TURN RIGHT TO N11, PROCEED TO MAJUBA PASS, ALONG THE OP, PASS PLATRAND TO STANDERTON, STOP FOR EFT TO N3 TO VOSLOORUS TAXI RANK, BACK TO N3, PASS IER STREET, JEPPE STREET, RISSIK STREET, TO ELOFF TO D, FROM BLOEMFONTEIN ROAD, PORT SHEPSTONE ROAD, BACK

	transport Department: Transport Province of KwaZulu-Natal		GAZETTE LGKZNG23-2019-SEP REGION: ALL
1)	Application Number: APP0110239	2)	Gazette Number: LGKZNG23-2019-SEP
3)	Applicant: SL MOLOI ID NO. 6404135292082 Association: MONDLO & DISTRICT TAXI OWNERS ASSOCIATION	4) J	Applicant Address: P.O BOX3105 EMONDLO 3105
5)	Existing Licence Holder: NOT APPLICABLE ID NO. NOT APPLICABLE	6)	Existing Licence Holder Address: NOT APPLICABLE
7)	Type of application: ADD AUTHORISATIONS/ROUTES	8)	Operating Licence Number: LGKZN0803000490
9)	Vehicle Type: MINIBUS	10)	1 X 15 (SEATED) + 0 (STANDING)
11)	Region: ZULULAND		
12.1	2207l01205GJ10052176 - MONDLO TO JOHANNESBURG		
	STARTING POINT: MONDLO TAXI RANK, TURN LEFT TO 3RD AVENUE, F P411 ROAD TO GRACE, TURN RIGHT TO P54 TO BLOOD RIVER, R34, P4 SAME NATIONAL ROAD TO CHARLESTOWN, VOLKSRUST, RIGHT TO R2 REFRESHMENTS, START TO R23 GREYLING STAD TO BALFOUR TO HE ALBERTON TO R23 TO GERMISTON TAXI RANK, BACK TO N3, LEFT TO DEVILLIERS STREET TO PARK TAXI RANK, PARK TAXI RANK TO BARA TO N2, OFF TO N11 TO PARK TAXI RANK, PICK UP AND BACK THE SAM	ASS UTRECH 23 TO PEREK IDELBERG, L COMMISSION CITY SOWET	T, TURN RIGHT TO N11, PROCEED TO MAJUBA PASS, ALONG THE OP, PASS PLATRAND TO STANDERTON, STOP FOR EFT TO N3 TO VOSLOORUS TAXI RANK, BACK TO N3, PASS IER STREET, JEPPE STREET, RISSIK STREET, TO ELOFF TO

		<b>transport</b> Department: Transport Province of KwaZulu-Natal		GAZETTE LGKZNG23-2019-SEP REGION: ALL
1)	Application Nun	nber: APP0110382	2)	Gazette Number: LGKZNG23-2019-SEP
3)	Applicant: L XAI ID NO. 66041852 Association: MO		4)	Applicant Address: P.O. BOX 526 EMONDLO KWAZULU-NATAL
5)	Existing Licence ID NO. NOT APF	e Holder: NOT APPLICABLE PLICABLE	6)	3105 Existing Licence Holder Address: NOT APPLICABLE
7)	Type of applicat	ion: ADD AUTHORISATIONS/ROUTES	8)	Operating Licence Number: LGKZN0803000868
9)	Vehicle Type: M	INIBUS	10)	1 X 15 (SEATED) + 0 (STANDING)
11)	Region: ZULULA	AND		
12.1	STARTING POIN P411 ROAD TO ( SAME NATIONAI REFRESHMENT ALBERTON TO F DEVILLIERS STF	GRACE, TURN RIGHT TO P54 TO BLOOD RIVER, R34, PASS L ROAD TO CHARLESTOWN, VOLKSRUST, RIGHT TO R23 S, START TO R23 GREYLING STAD TO BALFOUR TO HEIDE 123 TO GERMISTON TAXI RANK, BACK TO N3, LEFT TO COI	UTRECH O PEREK LBERG, L MMISSION Y SOWET	BINSIMBI STREET, PASS MONDLO POLICE STATION, PROCEED TO T, TURN RIGHT TO N11, PROCEED TO MAJUBA PASS, ALONG THE OP, PASS PLATRAND TO STANDERTON, STOP FOR EFT TO N3 TO VOSLOORUS TAXI RANK, BACK TO N3, PASS IER STREET, JEPPE STREET, RISSIK STREET, TO ELOFF TO D, FROM BLOEMFONTEIN ROAD, PORT SHEPSTONE ROAD, BACK

		<b>transport</b> Department: Transport Province of KwaZulu-Natal		GAZETTE LGKZNG23-2019-SEP REGION: ALL
1)	Application Nun	nber: APP0110387	2)	Gazette Number: LGKZNG23-2019-SEP
3)	Applicant: ST M ID NO. 59060453 Association: MC		4)	Applicant Address: PO BOX 689 EMONDLO KWAZULU-NATAL
5)	Existing Licence ID NO. NOT APP	<b>P Holder:</b> NOT APPLICABLE LICABLE	6)	3100 Existing Licence Holder Address: NOT APPLICABLE
7)	Type of applicat	ion: ADD AUTHORISATIONS/ROUTES	8)	Operating Licence Number: LGKZN0803000617
9)	Vehicle Type: M	INIBUS	10)	1 X 13 (SEATED) + 0 (STANDING)
11)	Region: ZULULA	ND		
12.1	STARTING POIN P411 ROAD TO O SAME NATIONAL REFRESHMENTS ALBERTON TO F DEVILLIERS STF	BRACE, TURN RIGHT TO P54 TO BLOOD RIVER, R34, PASS ROAD TO CHARLESTOWN, VOLKSRUST, RIGHT TO R23 TO S, START TO R23 GREYLING STAD TO BALFOUR TO HEIDEI 23 TO GERMISTON TAXI RANK, BACK TO N3, LEFT TO CON	UTRECHT O PEREK LBERG, LI MMISSION ( SOWET)	BINSIMBI STREET, PASS MONDLO POLICE STATION, PROCEED TO T, TURN RIGHT TO N11, PROCEED TO MAJUBA PASS, ALONG THE OP, PASS PLATRAND TO STANDERTON, STOP FOR EFT TO N3 TO VOSLOORUS TAXI RANK, BACK TO N3, PASS IER STREET, JEPPE STREET, RISSIK STREET, TO ELOFF TO D, FROM BLOEMFONTEIN ROAD, PORT SHEPSTONE ROAD, BACK

		<b>transport</b> Department: Transport Province of KwaZulu-Natal		GAZETTE LGKZNG23-2019-SEP REGION: ALL
1)	Application Nun	nber: APP0110390	2)	Gazette Number: LGKZNG23-2019-SEP
3)	Applicant: ST M ID NO. 59060453 Association: MC		4)	Applicant Address: PO BOX 689 EMONDLO KWAZULU-NATAL
5)	Existing Licence ID NO. NOT APP	e Holder: NOT APPLICABLE LICABLE	6)	3100 Existing Licence Holder Address: NOT APPLICABLE
7)	Type of applicat	ion: ADD AUTHORISATIONS/ROUTES	8)	Operating Licence Number: LGKZN0803000576
9)	Vehicle Type: M	INIBUS	10)	1 X 13 (SEATED) + 0 (STANDING)
11)	Region: ZULULA	ND		
12.1	STARTING POIN P411 ROAD TO ( SAME NATIONAL REFRESHMENTS ALBERTON TO F DEVILLIERS STF	GRACE, TURN RIGHT TO P54 TO BLOOD RIVER, R34, PASS ROAD TO CHARLESTOWN, VOLKSRUST, RIGHT TO R23 T S, START TO R23 GREYLING STAD TO BALFOUR TO HEIDEI 23 TO GERMISTON TAXI RANK, BACK TO N3, LEFT TO CON	UTRECHT O PEREK LBERG, LI MMISSION SOWET	BINSIMBI STREET, PASS MONDLO POLICE STATION, PROCEED TO T, TURN RIGHT TO N11, PROCEED TO MAJUBA PASS, ALONG THE OP, PASS PLATRAND TO STANDERTON, STOP FOR EFT TO N3 TO VOSLOORUS TAXI RANK, BACK TO N3, PASS IER STREET, IESPIK STREET, RISSIK STREET, TO ELOFF TO D, FROM BLOEMFONTEIN ROAD, PORT SHEPSTONE ROAD, BACK

	transport Department: Transport Province of KwaZulu-Natal		GAZETTE LGKZNG23-2019-SEP REGION: ALL
1)	Application Number: APP0110417	2)	Gazette Number: LGKZNG23-2019-SEP
3)	Applicant: TB MNTAMBO ID NO. 8011200678083 Association: MONDLO & DISTRICT TAXI OWNERS ASSOCIATION	4)	Applicant Address: P.O BOX 449 EMONDLO 3105
5)	Existing Licence Holder: NOT APPLICABLE ID NO. NOT APPLICABLE	6)	Existing Licence Holder Address: NOT APPLICABLE
7)	Type of application: ADD AUTHORISATIONS/ROUTES	8)	Operating Licence Number: LGKZN0803000851
9)	Vehicle Type: MINIBUS	10)	1 X 15 (SEATED) + 0 (STANDING)
11)	Region: ZULULAND		
12.1	2207I01205GJ10052176 - MONDLO TO JOHANNESBURG		
	STARTING POINT: MONDLO TAXI RANK, TURN LEFT TO 3RD AVENUE, RI P411 ROAD TO GRACE, TURN RIGHT TO P54 TO BLOOD RIVER, R34, PA3 SAME NATIONAL ROAD TO CHARLESTOWN, VOLKSRUST, RIGHT TO R22 REFRESHMENTS, START TO R23 GREYLING STAD TO BALFOUR TO HEII ALBERTON TO R23 TO GERMISTON TAXI RANK, BACK TO N3, LEFT TO C DEVILLIERS STREET TO PARK TAXI RANK, PARK TAXI RANK TO BARA C TO N2, OFF TO N11 TO PARK TAXI RANK, PICK UP AND BACK THE SAME	SS UTRECH 3 TO PEREK DELBERG, L COMMISSION	F, TURN RIGHT TO N11, PROCEED TO MAJUBA PASS, ALONG THE DP, PASS PLATRAND TO STANDERTON, STOP FOR EFT TO N3 TO VOSLOORUS TAXI RANK, BACK TO N3, PASS ER STREET, JEPPE STREET, RISSIK STREET, TO ELOFF TO

	transport Department: Transport Province of KwaZulu-Natal		GAZETTE LGKZNG23-2019-SEP REGION: ALL
1)	Application Number: APP0110418	2)	Gazette Number: LGKZNG23-2019-SEP
3)	Applicant: TB MNTAMBO ID NO. 8011200678083 Association: MONDLO & DISTRICT TAXI OWNERS ASSOCIATION	4)	Applicant Address: P.O BOX 449 EMONDLO 3105
5)	Existing Licence Holder: NOT APPLICABLE ID NO. NOT APPLICABLE	6)	Existing Licence Holder Address: NOT APPLICABLE
7)	Type of application: ADD AUTHORISATIONS/ROUTES	8)	Operating Licence Number: LGKZN0803000345
9)	Vehicle Type: MINIBUS	10)	1 X 15 (SEATED) + 0 (STANDING)
11)	Region: ZULULAND		
12.1	2207I01205GJ10052176 - MONDLO TO JOHANNESBURG STARTING POINT: MONDLO TAXI RANK, TURN LEFT TO 3RD AVENUE, RIGH P411 ROAD TO GRACE, TURN RIGHT TO P54 TO BLOOD RIVER, R34, PASS SAME NATIONAL ROAD TO CHARLESTOWN, VOLKSRUST, RIGHT TO R23 T REFRESHMENTS, START TO R23 GREYLING STAD TO BALFOUR TO HEIDE ALBERTON TO R23 TO GERMISTON TAXI RANK, BACK TO N3, LEFT TO CON DEVILLIERS STREET TO PARK TAXI RANK, PARK TAXI RANK TO BARA CITY TO N2, OFF TO N11 TO PARK TAXI RANK, PICK UP AND BACK THE SAME R	UTRECH O PEREK LBERG, L MMISSION Y SOWET	T, TURN RIGHT TO N11, PROCEED TO MAJUBA PASS, ALONG THE OP, PASS PLATRAND TO STANDERTON, STOP FOR EFT TO N3 TO VOSLOORUS TAXI RANK, BACK TO N3, PASS LER STREET, JEPPE STREET, RISSIK STREET, TO ELOFF TO

		<b>transport</b> Department: Transport Province of KwaZulu-Natal		GAZETTE LGKZNG23-2019-SEP REGION: ALL
1)	Application Nun	nber: APP0110535	2)	Gazette Number: LGKZNG23-2019-SEP
3)	Applicant: JMM ID NO. 60072456 Association: MC		4)	Applicant Address: PO BOX 812 EMONDLO KWAZULU-NATAL
5)	Existing Licence ID NO. NOT APP	<b>Holder:</b> NOT APPLICABLE LICABLE	6)	3105 Existing Licence Holder Address: NOT APPLICABLE
7)	Type of applicat	ion: ADD AUTHORISATIONS/ROUTES	8)	Operating Licence Number: LGKZN0803000448
9)	Vehicle Type: M	INIBUS	10)	1 X 15 (SEATED) + 0 (STANDING)
11)	Region: ZULULA	ND		
12.1	STARTING POIN P411 ROAD TO O SAME NATIONAL REFRESHMENTS ALBERTON TO F DEVILLIERS STF	RACE, TURN RIGHT TO P54 TO BLOOD RIVER, R34, PASS ROAD TO CHARLESTOWN, VOLKSRUST, RIGHT TO R23 TO S, START TO R23 GREYLING STAD TO BALFOUR TO HEIDEI 23 TO GERMISTON TAXI RANK, BACK TO N3, LEFT TO CON	UTRECHT O PEREKO LBERG, LE MMISSION / SOWETO	SINSIMBI STREET, PASS MONDLO POLICE STATION, PROCEED TO T, TURN RIGHT TO N11, PROCEED TO MAJUBA PASS, ALONG THE OP, PASS PLATRAND TO STANDERTON, STOP FOR EFT TO N3 TO VOSLOORUS TAXI RANK, BACK TO N3, PASS ER STREET, JEPPE STREET, RISSIK STREET, TO ELOFF TO D, FROM BLOEMFONTEIN ROAD, PORT SHEPSTONE ROAD, BACK

		<b>transport</b> Department: Transport Province of KwaZulu-Natal		GAZETTE LGKZNG23-2019-SEP REGION: ALL
1)	Application Nun	nber: APP0110538	2)	Gazette Number: LGKZNG23-2019-SEP
3)	Applicant: JMM ID NO. 60072456 Association: MC		4)	Applicant Address: PO BOX 812 EMONDLO KWAZULU-NATAL
5)	Existing Licence ID NO. NOT APF	e Holder: NOT APPLICABLE PLICABLE	6)	3105 Existing Licence Holder Address: NOT APPLICABLE
7)	Type of applicat	ion: ADD AUTHORISATIONS/ROUTES	8)	Operating Licence Number: LGKZN0803000623
9)	Vehicle Type: M	INIBUS	10)	1 X 15 (SEATED) + 0 (STANDING)
11)	Region: ZULULA	AND		
12.1	STARTING POIN P411 ROAD TO ( SAME NATIONAL REFRESHMENTS ALBERTON TO F DEVILLIERS STF	GRACE, TURN RIGHT TO P54 TO BLOOD RIVER, R34, PASS L ROAD TO CHARLESTOWN, VOLKSRUST, RIGHT TO R23 S, START TO R23 GREYLING STAD TO BALFOUR TO HEIDE 123 TO GERMISTON TAXI RANK, BACK TO N3, LEFT TO COI	UTRECHT O PEREK LBERG, LI MMISSION Y SOWET	BINSIMBI STREET, PASS MONDLO POLICE STATION, PROCEED TO T, TURN RIGHT TO N11, PROCEED TO MAJUBA PASS, ALONG THE OP, PASS PLATRAND TO STANDERTON, STOP FOR EFT TO N3 TO VOSLOORUS TAXI RANK, BACK TO N3, PASS IER STREET, IJEPPE STREET, RISSIK STREET, TO ELOFF TO D, FROM BLOEMFONTEIN ROAD, PORT SHEPSTONE ROAD, BACK

		<b>transport</b> Department: Transport Province of KwaZulu-Natal		GAZETTE LGKZNG23-2019-SEP REGION: ALL
1)	Application Nun	nber: APP0110638	2)	Gazette Number: LGKZNG23-2019-SEP
3)	Applicant: QP R ID NO. 72051554 Association: MC		4)	Applicant Address: P.O BOX1886 MONDLO KWAZULU-NATAL
5)	Existing Licence ID NO. NOT APF	<b>P Holder:</b> NOT APPLICABLE LICABLE	6)	3105 Existing Licence Holder Address: NOT APPLICABLE
7)	Type of applicat	ion: ADD AUTHORISATIONS/ROUTES	8)	Operating Licence Number: LGKZN0803000379
9)	Vehicle Type: M	INIBUS	10)	1 X 15 (SEATED) + 0 (STANDING)
11)	Region: ZULULA	ND		
12.1	STARTING POIN P411 ROAD TO ( SAME NATIONAI REFRESHMENTS ALBERTON TO F DEVILLIERS STF	BRACE, TURN RIGHT TO P54 TO BLOOD RIVER, R34, PASS ROAD TO CHARLESTOWN, VOLKSRUST, RIGHT TO R23 T S, START TO R23 GREYLING STAD TO BALFOUR TO HEIDEI 23 TO GERMISTON TAXI RANK, BACK TO N3, LEFT TO CON	UTRECHT O PEREK LBERG, LI MMISSION / SOWET	BINSIMBI STREET, PASS MONDLO POLICE STATION, PROCEED TO , TURN RIGHT TO N11, PROCEED TO MAJUBA PASS, ALONG THE DP, PASS PLATRAND TO STANDERTON, STOP FOR EFT TO N3 TO VOSLOORUS TAXI RANK, BACK TO N3, PASS ER STREET, JEPPE STREET, RISSIK STREET, TO ELOFF TO D, FROM BLOEMFONTEIN ROAD, PORT SHEPSTONE ROAD, BACK

		<b>transport</b> Department: Transport Province of KwaZulu-Natal		GAZETTE LGKZNG23-2019-SEP REGION: ALL
1)	Application Nun	nber: APP0110640	2)	Gazette Number: LGKZNG23-2019-SEP
3)	Applicant: QP R ID NO. 72051554 Association: MC		4)	Applicant Address: P.O BOX1886 MONDLO KWAZULU-NATAL
5)	Existing Licence ID NO. NOT APP	e Holder: NOT APPLICABLE LICABLE	6)	3105 Existing Licence Holder Address: NOT APPLICABLE
7)	Type of applicat	ion: ADD AUTHORISATIONS/ROUTES	8)	Operating Licence Number: LGKZN0803000708
9)	Vehicle Type: M	INIBUS	10)	1 X 14 (SEATED) + 0 (STANDING)
11)	Region: ZULULA	ND		
12.1	STARTING POIN P411 ROAD TO ( SAME NATIONAL REFRESHMENTS ALBERTON TO F DEVILLIERS STF	GRACE, TURN RIGHT TÓ P54 TO BLOOD RIVER, R34, ÞASS - ROAD TO CHARLESTOWN, VOLKSRUST, RIGHT TO R23 T S, START TO R23 GREYLING STAD TO BALFOUR TO HEIDE 123 TO GERMISTON TAXI RANK, BACK TO N3, LEFT TO CON	UTRECHT O PEREK LBERG, LI MMISSION ( SOWET)	BINSIMBI STREET, PASS MONDLO POLICE STATION, PROCEED TO T, TURN RIGHT TO N11, PROCEED TO MAJUBA PASS, ALONG THE OP, PASS PLATRAND TO STANDERTON, STOP FOR EFT TO N3 TO VOSLOORUS TAXI RANK, BACK TO N3, PASS IER STREET, RISSIK STREET, TO ELOFF TO D, FROM BLOEMFONTEIN ROAD, PORT SHEPSTONE ROAD, BACK

		<b>transport</b> Department: Transport Province of KwaZulu-Natal		GAZETTE LGKZNG23-2019-SEP REGION: ALL
1)	Application Nun	nber: APP0110688	2)	Gazette Number: LGKZNG23-2019-SEP
3)	Applicant: MM k ID NO. 59090756 Association: MC		4)	Applicant Address: PO BOX 960 EMONDLO KWAZULU-NATAL 3105
5)	Existing Licence ID NO. NOT APF	e Holder: NOT APPLICABLE LICABLE	6)	Existing Licence Holder Address: NOT APPLICABLE
7)	Type of applicat	ion: ADD AUTHORISATIONS/ROUTES	8)	Operating Licence Number: LGKZN0803001198
9)	Vehicle Type: M	INIBUS	10)	1 X 15 (SEATED) + 0 (STANDING)
11)	Region: ZULULA	ND		
12.1	STARTING POIN P411 ROAD TO ( SAME NATIONAL REFRESHMENT ALBERTON TO F DEVILLIERS STF	GRACE, TURN RIGHT TO P54 TO BLOOD RIVER, R34, PASS ROAD TO CHARLESTOWN, VOLKSRUST, RIGHT TO R23 TS S, START TO R23 GREYLING STAD TO BALFOUR TO HEIDEI 23 TO GERMISTON TAXI RANK, BACK TO N3, LEFT TO CON	UTRECH O PEREK LBERG, L MMISSION ( SOWET)	BINSIMBI STREET, PASS MONDLO POLICE STATION, PROCEED TO T, TURN RIGHT TO N11, PROCEED TO MAJUBA PASS, ALONG THE OP, PASS PLATRAND TO STANDERTON, STOP FOR EFT TO N3 TO VOSLOORUS TAXI RANK, BACK TO N3, PASS UER STREET, JEPPE STREET, RISSIK STREET, TO ELOFF TO D, FROM BLOEMFONTEIN ROAD, PORT SHEPSTONE ROAD, BACK

	transport Department: Transport Province of KwaZulu-Natal		GAZETTE LGKZNG23-2019-SEP REGION: ALL
1)	Application Number: APP0110697	2)	Gazette Number: LGKZNG23-2019-SEP
3)	Applicant: MS BUTHELEZI ID NO. 6910285562082 Association: MONDLO & DISTRICT TAXI OWNERS ASSOCIATION	4)	Applicant Address: P O BOX 634 EMONDLO KWA-ZULU NATAL 3105
5)	Existing Licence Holder: NOT APPLICABLE ID NO. NOT APPLICABLE	6)	Existing Licence Holder Address: NOT APPLICABLE
7)	Type of application: ADD AUTHORISATIONS/ROUTES	8)	Operating Licence Number: LGKZN0803000788
9)	Vehicle Type: MINIBUS	10)	1 X 15 (SEATED) + 0 (STANDING)
11)	Region: ZULULAND		
12.1	2207I01205GJ10052176 - MONDLO TO JOHANNESBURG STARTING POINT: MONDLO TAXI RANK, TURN LEFT TO 3RD AVENUE, RIC P411 ROAD TO GRACE, TURN RIGHT TO P54 TO BLOOD RIVER, R34, PAS SAME NATIONAL ROAD TO CHARLESTOWN, VOLKSRUST, RIGHT TO R23 REFRESHMENTS, START TO R23 GREYLING STAD TO BALFOUR TO HEID ALBERTON TO R23 TO GERMISTON TAXI RANK, BACK TO N3, LEFT TO CC DEVILLIERS STREET TO PARK TAXI RANK, PARK TAXI RANK TO BARK TO BARG TO N2, OFF TO N11 TO PARK TAXI RANK, PICK UP AND BACK THE SAME	S UTRECH TO PEREK DELBERG, L DMMISSION TY SOWET	F, TURN RIGHT TO N11, PROCEED TO MAJUBA PASS, ALONG THE OP, PASS PLATRAND TO STANDERTON, STOP FOR EFT TO N3 TO VOSLOORUS TAXI RANK, BACK TO N3, PASS IER STREET, JEPPE STREET, RISSIK STREET, TO ELOFF TO

		<b>transport</b> Department: Transport Province of KwaZulu-Natal		GAZETTE LGKZNG23-2019-SEP REGION: ALL
1)	Application Nun	nber: APP0110702	2)	Gazette Number: LGKZNG23-2019-SEP
3)	Applicant: MS B ID NO. 69102855 Association: MC		4)	Applicant Address: P O BOX 634 EMONDLO KWA-ZULU NATAL 3105
5)	Existing Licence ID NO. NOT APF	e Holder: NOT APPLICABLE LICABLE	6)	Existing Licence Holder Address: NOT APPLICABLE
7)	Type of applicat	ion: ADD AUTHORISATIONS/ROUTES	8)	Operating Licence Number: LGKZN0803000911
9)	Vehicle Type: M	INIBUS	10)	1 X 15 (SEATED) + 0 (STANDING)
11)	Region: ZULULA	ND		
12.1	STARTING POIN P411 ROAD TO ( SAME NATIONAL REFRESHMENT ALBERTON TO F DEVILLIERS STF	GRACE, TURN RIGHT TO P54 TO BLOOD RIVER, R34, PASS ROAD TO CHARLESTOWN, VOLKSRUST, RIGHT TO R23 TS S, START TO R23 GREYLING STAD TO BALFOUR TO HEIDEI 223 TO GERMISTON TAXI RANK, BACK TO N3, LEFT TO CON	UTRECH O PEREK LBERG, L MMISSION ( SOWET)	BINSIMBI STREET, PASS MONDLO POLICE STATION, PROCEED TO T, TURN RIGHT TO N11, PROCEED TO MAJUBA PASS, ALONG THE OP, PASS PLATRAND TO STANDERTON, STOP FOR EFT TO N3 TO VOSLOORUS TAXI RANK, BACK TO N3, PASS IER STREET, JEPPE STREET, RISSIK STREET, TO ELOFF TO D, FROM BLOEMFONTEIN ROAD, PORT SHEPSTONE ROAD, BACK

		<b>transport</b> Department: Transport Province of KwaZulu-Natal		GAZETTE LGKZNG23-2019-SEP REGION: ALL
1)	Application Nun	nber: APP0111080	2)	Gazette Number: LGKZNG23-2019-SEP
3)	Applicant: MH K ID NO. 55120952 Association: MC		4)	Applicant Address: PO BOX2166 EMONDLO KWAZULU-NATAL
5)	Existing Licence ID NO. NOT APF	e Holder: NOT APPLICABLE PLICABLE	6)	3105 Existing Licence Holder Address: NOT APPLICABLE
7)	Type of applicat	ion: ADD AUTHORISATIONS/ROUTES	8)	Operating Licence Number: LGKZN0803000385
9)	Vehicle Type: M	INIBUS	10)	1 X 15 (SEATED) + 0 (STANDING)
11)	Region: ZULULA	AND		
12.1	STARTING POIN P411 ROAD TO ( SAME NATIONAI REFRESHMENT ALBERTON TO F DEVILLIERS STF	GRACE, TURN RIGHT TO P54 TO BLOOD RIVER, R34, PASS L ROAD TO CHARLESTOWN, VOLKSRUST, RIGHT TO R23 S, START TO R23 GREYLING STAD TO BALFOUR TO HEIDE 123 TO GERMISTON TAXI RANK, BACK TO N3, LEFT TO COI	UTRECH O PEREK LBERG, L MMISSION Y SOWET	BINSIMBI STREET, PASS MONDLO POLICE STATION, PROCEED TO T, TURN RIGHT TO N11, PROCEED TO MAJUBA PASS, ALONG THE OP, PASS PLATRAND TO STANDERTON, STOP FOR EFT TO N3 TO VOSLOORUS TAXI RANK, BACK TO N3, PASS IER STREET, JEPPE STREET, RISSIK STREET, TO ELOFF TO D, FROM BLOEMFONTEIN ROAD, PORT SHEPSTONE ROAD, BACK

		<b>transport</b> Department: Transport Province of KwaZulu-Natal		GAZETTE LGKZNG23-2019-SEP REGION: ALL
1)	Application Nun	nber: APP0111084	2)	Gazette Number: LGKZNG23-2019-SEP
3)	Applicant: MH K ID NO. 55120952 Association: MC		4)	Applicant Address: PO BOX2166 EMONDLO KWAZULU-NATAL
5)	Existing Licence ID NO. NOT APP	<b>Holder:</b> NOT APPLICABLE PLICABLE	6)	3105 Existing Licence Holder Address: NOT APPLICABLE
7)	Type of applicat	ion: ADD AUTHORISATIONS/ROUTES	8)	Operating Licence Number: LGKZN0803000386
9)	Vehicle Type: M	INIBUS	10)	1 X 15 (SEATED) + 0 (STANDING)
11)	Region: ZULULA	ND		
12.1	STARTING POIN P411 ROAD TO O SAME NATIONAL REFRESHMENTS ALBERTON TO F DEVILLIERS STF	GRACE, TURN RIGHT TO P54 TO BLOOD RIVER, R34, PASS ROAD TO CHARLESTOWN, VOLKSRUST, RIGHT TO R23 TO S, START TO R23 GREYLING STAD TO BALFOUR TO HEIDEI 23 TO GERMISTON TAXI RANK, BACK TO N3, LEFT TO CON	UTRECH O PEREK LBERG, L MMISSION SOWET	BINSIMBI STREET, PASS MONDLO POLICE STATION, PROCEED TO I, TURN RIGHT TO N11, PROCEED TO MAJUBA PASS, ALONG THE OP, PASS PLATRAND TO STANDERTON, STOP FOR EFT TO NS TO VOSLOORUS TAXI RANK, BACK TO N3, PASS IER STREET, JEPPE STREET, RISSIK STREET, TO ELOFF TO D, FROM BLOEMFONTEIN ROAD, PORT SHEPSTONE ROAD, BACK

	transport Department: Transport Province of KwaZulu-Natal		GAZETTE LGKZNG23-2019-SEP REGION: ALL
1)	Application Number: APP0111194	2)	Gazette Number: LGKZNG23-2019-SEP
3)	Applicant: NE MNTAMBO ID NO. 6906090415086 Association: MONDLO & DISTRICT TAXI OWNERS ASSOCIATION	4)	Applicant Address: PO BOX2507 EMONDLO 3105
5)	Existing Licence Holder: NOT APPLICABLE ID NO. NOT APPLICABLE	6)	Existing Licence Holder Address: NOT APPLICABLE
7)	Type of application: ADD AUTHORISATIONS/ROUTES	8)	Operating Licence Number: LGKZN0803000051
9)	Vehicle Type: MINIBUS	10)	1 X 15 (SEATED) + 0 (STANDING)
11)	Region: ZULULAND		
12.1	2207I01205GJ10052176 - MONDLO TO JOHANNESBURG STARTING POINT: MONDLO TAXI RANK, TURN LEFT TO 3RD AVENUE, RIGH P411 ROAD TO GRACE, TURN RIGHT TO P54 TO BLOOD RIVER, R34, PASS SAME NATIONAL ROAD TO CHARLESTOWN, VOLKSRUST, RIGHT TO R23 T REFRESHMENTS, START TO R23 GREYLING STAD TO BALFOUR TO HEIDE ALBERTON TO R23 TO GERMISTON TAXI RANK, BACK TO N3, LEFT TO CON DEVILLIERS STREET TO PARK TAXI RANK, PARK TAXI RANK TO BARA CITY TO N2, OFF TO N11 TO PARK TAXI RANK, PICK UP AND BACK THE SAME R	UTRECH O PEREK LBERG, L MMISSION Y SOWET	T, TURN RIGHT TO N11, PROCEED TO MAJUBA PASS, ALONG THE OP, PASS PLATRAND TO STANDERTON, STOP FOR EFT TO N3 TO VOSLOORUS TAXI RANK, BACK TO N3, PASS IER STREET, JEPPE STREET, RISSIK STREET, TO ELOFF TO

	<b>transport</b> Department:         Transport         Province of KwaZulu-Natal		GAZETTE LGKZNG23-2019-SEP REGION: ALL
1)	Application Number: APP0111505	2)	Gazette Number: LGKZNG23-2019-SEP
3)	Applicant: NT KUNENE ID NO. 5502200563088 Association: MONDLO & DISTRICT TAXI OWNERS ASSOCIATION	4)	Applicant Address: PO BOX 267 MONDLO 3105
5)	Existing Licence Holder: NOT APPLICABLE ID NO. NOT APPLICABLE	6)	Existing Licence Holder Address: NOT APPLICABLE
7)	Type of application: ADD AUTHORISATIONS/ROUTES	8)	Operating Licence Number: LGKZN0803000658
9)	Vehicle Type: MINIBUS	10)	1 X 15 (SEATED) + 0 (STANDING)
11)	Region: ZULULAND		
12.1	2207I01205GJ10052176 - MONDLO TO JOHANNESBURG		
	STARTING POINT: MONDLO TAXI RANK, TURN LEFT TO 3RD AVENUE, RIG P411 ROAD TO GRACE, TURN RIGHT TO P54 TO BLOOD RIVER, R34, PAS SAME NATIONAL ROAD TO CHARLESTOWN, VOLKSRUST, RIGHT TO P23 REFRESHMENTS, START TO R23 GREYLING STAD TO BALFOUR TO HEID ALBERTON TO R23 TO GERMISTON TAXI RANK, BACK TO N3, LEFT TO CC DEVILLIERS STREET TO PARK TAXI RANK, PARK TAXI RANK TO BARA CI TO N2, OFF TO N11 TO PARK TAXI RANK, PICK UP AND BACK THE SAME	S UTRECHT TO PEREK ELBERG, LI DMMISSION TY SOWET	T, TURN RIGHT TO N11, PROCEED TO MAJUBA PASS, ALONG THE OP, PASS PLATRAND TO STANDERTON, STOP FOR EFT TO N3 TO VOSLOORUS TAXI RANK, BACK TO N3, PASS IER STREET, JEPPE STREET, RISSIK STREET, TO ELOFF TO

	transport Department: Transport Province of KwaZulu-Natal		GAZETTE LGKZNG23-2019-SEP REGION: ALL
1)	Application Number: APP0111506	2)	Gazette Number: LGKZNG23-2019-SEP
3)	Applicant: NT KUNENE ID NO. 5502200563088 Association: MONDLO & DISTRICT TAXI OWNERS ASSOCIATION	4)	Applicant Address: PO BOX 267 MONDLO 3105
5)	Existing Licence Holder: NOT APPLICABLE ID NO. NOT APPLICABLE	6)	Existing Licence Holder Address: NOT APPLICABLE
7)	Type of application: ADD AUTHORISATIONS/ROUTES	8)	Operating Licence Number: LGKZN0803000283
9)	Vehicle Type: MINIBUS	10)	1 X 15 (SEATED) + 0 (STANDING)
11)	Region: ZULULAND		
12.1	2207I01205GJ10052176 - MONDLO TO JOHANNESBURG STARTING POINT: MONDLO TAXI RANK, TURN LEFT TO 3RD AVENUE, RIGH P411 ROAD TO GRACE, TURN RIGHT TO P54 TO BLOOD RIVER, R34, PASS SAME NATIONAL ROAD TO CHARLESTOWN, VOLKSRUST, RIGHT TO R23 T REFRESHMENTS, START TO R23 GREYLING STAD TO BALFOUR TO HEIDE ALBERTON TO R23 TO GERMISTON TAXI RANK, BACK TO N3, LEFT TO CON DEVILLIERS STREET TO PARK TAXI RANK, PARK TAXI RANK TO BARA CITY TO N2, OFF TO N11 TO PARK TAXI RANK, PICK UP AND BACK THE SAME R	UTRECH O PEREK LBERG, L MMISSION Y SOWET	T, TURN RIGHT TO N11, PROCEED TO MAJUBA PASS, ALONG THE OP, PASS PLATRAND TO STANDERTON, STOP FOR EFT TO N3 TO VOSLOORUS TAXI RANK, BACK TO N3, PASS IER STREET, JEPPE STREET, RISSIK STREET, TO ELOFF TO

	<b>transport</b> Department:         Transport         Province of KwaZulu-Natal		GAZETTE LGKZNG23-2019-SEP REGION: ALL
1)	Application Number: APP0111508	2)	Gazette Number: LGKZNG23-2019-SEP
3)	Applicant: NT KUNENE ID NO. 5502200563088 Association: MONDLO & DISTRICT TAXI OWNERS ASSOCIATIO	<b>4)</b> N	Applicant Address: PO BOX 267 MONDLO 3105
5)	Existing Licence Holder: NOT APPLICABLE ID NO. NOT APPLICABLE	6)	Existing Licence Holder Address: NOT APPLICABLE
7)	Type of application: ADD AUTHORISATIONS/ROUTES	8)	Operating Licence Number: LGKZN0803001228
9)	Vehicle Type: MINIBUS	10)	1 X 15 (SEATED) + 0 (STANDING)
11)	Region: ZULULAND		
12.1	2207I01205GJ10052176 - MONDLO TO JOHANNESBURG		
	STARTING POINT: MONDLO TAXI RANK, TURN LEFT TO 3RD AVENUE, P411 ROAD TO GRACE, TURN RIGHT TO P54 TO BLOOD RIVER, R34, P SAME NATIONAL ROAD TO CHARLESTOWN, VOLKSRUST, RIGHT TO F REFRESHMENTS, START TO R23 GREYLING STAD TO BALFOUR TO H ALBERTON TO R23 TO GERMISTON TAXI RANK, BACK TO N3, LEFT TO DEVILLIERS STREET TO PARK TAXI RANK, PARK TAXI RANK TO BARA TO N2, OFF TO N11 TO PARK TAXI RANK, PICK UP AND BACK THE SAM	ASS UTRECHT 23 TO PEREKO EIDELBERG, LE COMMISSION CITY SOWETO	T, TURN RIGHT TO N11, PROCEED TO MAJUBA PASS, ALONG THE OP, PASS PLATRAND TO STANDERTON, STOP FOR EFT TO N3 TO VOSLOORUS TAXI RANK, BACK TO N3, PASS ER STREET, JEPPE STREET, RISSIK STREET, TO ELOFF TO

		<b>transport</b> Department: Transport Province of KwaZulu-Natal		GAZETTE LGKZNG23-2019-SEP REGION: ALL
1)	Application Nun	nber: APP0111662	2)	Gazette Number: LGKZNG23-2019-SEP
3)	Applicant: SZ M ID NO. 56032756 Association: MC		4)	Applicant Address: PO BOX 10054 VRYHEID KWAZULU-NATAL
5)	Existing Licence ID NO. NOT APF	e Holder: NOT APPLICABLE PLICABLE	6)	3100 Existing Licence Holder Address: NOT APPLICABLE
7)	Type of applicat	tion: ADD AUTHORISATIONS/ROUTES	8)	Operating Licence Number: LGKZN0803000592
9)	Vehicle Type: M	INIBUS	10)	1 X 15 (SEATED) + 0 (STANDING)
11)	Region: ZULULA	AND		
12.1	STARTING POIN P411 ROAD TO ( SAME NATIONAI REFRESHMENT ALBERTON TO F DEVILLIERS STF	GRACE, TURN RIGHT TÓ P54 TO BLOOD RIVER, R34, ÞASS L ROAD TO CHARLESTOWN, VOLKSRUST, RIGHT TO R33 S, START TO R23 GREYLING STAD TO BALFOUR TO HEIDE 123 TO GERMISTON TAXI RANK, BACK TO N3, LEFT TO COI	UTRECH O PEREK LBERG, L MMISSION Y SOWET	BINSIMBI STREET, PASS MONDLO POLICE STATION, PROCEED TO T, TURN RIGHT TO N11, PROCEED TO MAJUBA PASS, ALONG THE OP, PASS PLATRAND TO STANDERTON, STOP FOR EFT TO N3 TO VOSLOORUS TAXI RANK, BACK TO N3, PASS IER STREET, JEPPE STREET, RISSIK STREET, TO ELOFF TO D, FROM BLOEMFONTEIN ROAD, PORT SHEPSTONE ROAD, BACK

		Transport Department: Transport Province of KwaZulu-Natal		GAZETTE LGKZNG23-2019-SEP REGION: ALL
1)	Application Numb	er: APP0112224	2)	Gazette Number: LGKZNG23-2019-SEP
3)	Applicant: NJ KUE ID NO. 5809305663 Association: MON		4)	Applicant Address: PO. BOX 798 EMONDLO KWAZULU-NATAL
5)	Existing Licence H ID NO. NOT APPLI	Holder: NOT APPLICABLE CABLE	6)	3105 Existing Licence Holder Address: NOT APPLICABLE
7)	Type of applicatio	n: ADD AUTHORISATIONS/ROUTES	8)	Operating Licence Number: LGKZN0803000438
9)	Vehicle Type: MIN	IBUS	10)	1 X 13 (SEATED) + 0 (STANDING)
11)	Region: ZULULAN	D		
12.1	STARTING POINT: P411 ROAD TO GR SAME NATIONAL F REFRESHMENTS, ALBERTON TO R22 DEVILLIERS STREI	ACE, TURN RIGHT TO P54 TO BLOOD RIVER, R34, PASS I IOAD TO CHARLESTOWN, VOLKSRUST, RIGHT TO R23 TO START TO R23 GREYLING STAD TO BALFOUR TO HEIDEL I TO GERMISTON TAXI RANK, BACK TO N3, LEFT TO COM	UTRECH D PEREK BERG, L MISSION SOWET	BINSIMBI STREET, PASS MONDLO POLICE STATION, PROCEED TO I, TURN RIGHT TO N11, PROCEED TO MAJUBA PASS, ALONG THE OP, PASS PLATRAND TO STANDERTON, STOP FOR EFT TO NS TO VOSLOORUS TAXI RANK, BACK TO N3, PASS IER STREET, JEPPE STREET, RISSIK STREET, TO ELOFF TO D, FROM BLOEMFONTEIN ROAD, PORT SHEPSTONE ROAD, BACK

		<b>transport</b> Department: Transport Province of KwaZulu-Natal		GAZETTE LGKZNG23-2019-SEP REGION: ALL
1)	Application Nun	nber: APP0112245	2)	Gazette Number: LGKZNG23-2019-SEP
3)	Applicant: SA Z ID NO. 66040455 Association: MC		4)	Applicant Address: PO BOX 512 EMONDLO KWAZULU-NATAL
5)	Existing Licence ID NO. NOT APP	e Holder: NOT APPLICABLE LICABLE	6)	3105 Existing Licence Holder Address: NOT APPLICABLE
7)	Type of applicat	ion: ADD AUTHORISATIONS/ROUTES	8)	Operating Licence Number: LGKZN0803000452
9)	Vehicle Type: M	INIBUS	10)	1 X 15 (SEATED) + 0 (STANDING)
11)	Region: ZULULA	ND		
12.1	STARTING POIN P411 ROAD TO ( SAME NATIONAL REFRESHMENTS ALBERTON TO F DEVILLIERS STF	GRACE, TURN RIGHT TO P54 TO BLOOD RIVER, R34, PASS ROAD TO CHARLESTOWN, VOLKSRUST, RIGHT TO R23 T S, START TO R23 GREYLING STAD TO BALFOUR TO HEIDEI 23 TO GERMISTON TAXI RANK, BACK TO N3, LEFT TO CON	UTRECHT O PEREK LBERG, LI MMISSION SOWET	BINSIMBI STREET, PASS MONDLO POLICE STATION, PROCEED TO T, TURN RIGHT TO N11, PROCEED TO MAJUBA PASS, ALONG THE OP, PASS PLATRAND TO STANDERTON, STOP FOR EFT TO N3 TO VOSLOORUS TAXI RANK, BACK TO N3, PASS IER STREET, RISSIK STREET, TO ELOFF TO D, FROM BLOEMFONTEIN ROAD, PORT SHEPSTONE ROAD, BACK

		<b>transport</b> Department: Transport Province of KwaZulu-Natal		GAZETTE LGKZNG23-2019-SEP REGION: ALL
1)	Application Num	iber: APP0112247	2)	Gazette Number: LGKZNG23-2019-SEP
3)	Applicant: SA ZV ID NO. 66040455 Association: MC		4)	Applicant Address: PO BOX 512 EMONDLO KWAZULU-NATAL
5)	Existing Licence ID NO. NOT APP	Holder: NOT APPLICABLE LICABLE	6)	3105 Existing Licence Holder Address: NOT APPLICABLE
7)	Type of applicat	ion: ADD AUTHORISATIONS/ROUTES	8)	Operating Licence Number: LGKZN0803001001
9)	Vehicle Type: M	NIBUS	10)	1 X 15 (SEATED) + 0 (STANDING)
11)	Region: ZULULA	ND		
12.1	STARTING POIN P411 ROAD TO G SAME NATIONAL REFRESHMENTS ALBERTON TO R DEVILLIERS STR	RACE, TURN RIGHT TO P54 TO BLOOD RIVER, R34, PASS ROAD TO CHARLESTOWN, VOLKSRUST, RIGHT TO R23 TO S, START TO R23 GREYLING STAD TO BALFOUR TO HEIDEI 23 TO GERMISTON TAXI RANK, BACK TO N3, LEFT TO CON	UTRECH O PEREK LBERG, L MMISSION SOWET	BINSIMBI STREET, PASS MONDLO POLICE STATION, PROCEED TO T, TURN RIGHT TO N11, PROCEED TO MAJUBA PASS, ALONG THE OP, PASS PLATRAND TO STANDERTON, STOP FOR EFT TO N3 TO VOSLOORUS TAXI RANK, BACK TO N3, PASS IER STREET, JEPPE STREET, RISSIK STREET, TO ELOFF TO D, FROM BLOEMFONTEIN ROAD, PORT SHEPSTONE ROAD, BACK

		<b>transport</b> Department: Transport Province of KwaZulu-Natal		GAZETTE LGKZNG23-2019-SEP REGION: ALL
1)	Application Nun	nber: APP0112306	2)	Gazette Number: LGKZNG23-2019-SEP
3)	Applicant: NG B ID NO. 64120402 Association: MC		4)	Applicant Address: PO BOX 1578 EMONDLO KWAZULU-NATAL
5)	Existing Licence ID NO. NOT APF	e Holder: NOT APPLICABLE LICABLE	6)	3105 Existing Licence Holder Address: NOT APPLICABLE
7)	Type of applicat	ion: ADD AUTHORISATIONS/ROUTES	8)	Operating Licence Number: LGKZN0803000950
9)	Vehicle Type: M	INIBUS	10)	1 X 15 (SEATED) + 0 (STANDING)
11)	Region: ZULULA	ND		
12.1	STARTING POIN P411 ROAD TO ( SAME NATIONAL REFRESHMENTS ALBERTON TO F DEVILLIERS STF	GRACE, TURN RIGHT TO P54 TO BLOOD RIVER, R34, PASS ROAD TO CHARLESTOWN, VOLKSRUST, RIGHT TO R33 S, START TO R23 GREYLING STAD TO BALFOUR TO HEIDE 23 TO GERMISTON TAXI RANK, BACK TO N3, LEFT TO COI	UTRECH O PEREK LBERG, L MMISSION Y SOWET	BINSIMBI STREET, PASS MONDLO POLICE STATION, PROCEED TO T, TURN RIGHT TO N11, PROCEED TO MAJUBA PASS, ALONG THE OP, PASS PLATRAND TO STANDERTON, STOP FOR EFT TO N3 TO VOSLOORUS TAXI RANK, BACK TO N3, PASS IER STREET, RISSIK STREET, TO ELOFF TO D, FROM BLOEMFONTEIN ROAD, PORT SHEPSTONE ROAD, BACK

		<b>transport</b> Department: Transport Province of KwaZulu-Natal		GAZETTE LGKZNG23-2019-SEP REGION: ALL
1)	Application Nun	nber: APP0112307	2)	Gazette Number: LGKZNG23-2019-SEP
3)	Applicant: NG B ID NO. 64120402 Association: MC		4)	Applicant Address: PO BOX 10212 EMONDLO KWAZULU-NATAL
5)	Existing Licence ID NO. NOT APF	<b>B Holder:</b> NOT APPLICABLE LICABLE	6)	3105 Existing Licence Holder Address: NOT APPLICABLE
7)	Type of applicat	ion: ADD AUTHORISATIONS/ROUTES	8)	Operating Licence Number: LGKZN0803000474
9)	Vehicle Type: M	INIBUS	10)	1 X 15 (SEATED) + 0 (STANDING)
11)	Region: ZULULA	ND		
12.1	STARTING POIN P411 ROAD TO ( SAME NATIONAI REFRESHMENTS ALBERTON TO F DEVILLIERS STF	BRACE, TURN RIGHT TO P54 TO BLOOD RIVER, R34, PASS ROAD TO CHARLESTOWN, VOLKSRUST, RIGHT TO R23 TO S, START TO R23 GREYLING STAD TO BALFOUR TO HEIDEI 23 TO GERMISTON TAXI RANK, BACK TO N3, LEFT TO CON	UTRECH O PEREK LBERG, L MMISSION SOWET	BINSIMBI STREET, PASS MONDLO POLICE STATION, PROCEED TO T, TURN RIGHT TO N11, PROCEED TO MAJUBA PASS, ALONG THE OP, PASS PLATRAND TO STANDERTON, STOP FOR EFT TO N3 TO VOSLOORUS TAXI RANK, BACK TO N3, PASS IER STREET, JEPPE STREET, RISSIK STREET, TO ELOFF TO D, FROM BLOEMFONTEIN ROAD, PORT SHEPSTONE ROAD, BACK

	transport Department: Transport Province of KwaZulu-Natal		GAZETTE LGKZNG23-2019-SEP REGION: ALL
1)	Application Number: APP0112526	2)	Gazette Number: LGKZNG23-2019-SEP
3)	Applicant: AMP BUTHELEZI ID NO. 7006145498085 Association: MONDLO & DISTRICT TAXI OWNERS ASSOCIATION	4)	Applicant Address: P.O BOX 1564 EMONDLO 3105
5)	Existing Licence Holder: NOT APPLICABLE ID NO. NOT APPLICABLE	6)	Existing Licence Holder Address: NOT APPLICABLE
7)	Type of application: ADD AUTHORISATIONS/ROUTES	8)	Operating Licence Number: LGKZN0803000702
9)	Vehicle Type: MINIBUS	10)	1 X 15 (SEATED) + 0 (STANDING)
11)	Region: ZULULAND		
12.1	2207/01205GJ10052176 - MONDLO TO JOHANNESBURG STARTING POINT: MONDLO TAXI RANK, TURN LEFT TO 3RD AVENUE, RIGH P411 ROAD TO GRACE, TURN RIGHT TO P54 TO BLOOD RIVER, R34, PASS SAME NATIONAL ROAD TO CHARLESTOWN, VOLKSRUST, RIGHT TO R23 T REFRESHMENTS, START TO R23 GREYLING STAD TO BALFOUR TO HEIDE ALBERTON TO R23 TO GERMISTON TAXI RANK, BACK TO N3, LEFT TO COI DEVILLIERS STREET TO PARK TAXI RANK, PARK TAXI RANK TO BARA CIT TO N2, OFF TO N11 TO PARK TAXI RANK, PICK UP AND BACK THE SAME R	UTRECH O PEREK LBERG, L MMISSION Y SOWET	T, TURN RIGHT TO N11, PROCEED TO MAJUBA PASS, ALONG THE OP, PASS PLATRAND TO STANDERTON, STOP FOR EFT TO N3 TO VOSLOORUS TAXI RANK, BACK TO N3, PASS UER STREET, JEPPE STREET, RISSIK STREET, TO ELOFF TO

		<b>transport</b> Department: Transport Province of KwaZulu-Natal		GAZETTE LGKZNG23-2019-SEP REGION: ALL
1)	Application Nun	nber: APP0113043	2)	Gazette Number: LGKZNG23-2019-SEP
3)	Applicant: SELV ID NO. 67031352 Association: NC		4)	Applicant Address: SS BRIXHAM ROAD ORIENT HEIGHTS 3201
5)	Existing Licence ID NO. 33050550	e Holder: RG NAICKER )84081	6)	Existing Licence Holder Address: SS BRIXHAM ROAD ORIENT HEIGHTS 3201
7)	Type of applicat	ion: DECEASED TRANSFER AND NEW OPERATING CONVERSION	8)	Operating Licence Number: 253337
9)	Vehicle Type: M	INIBUS TAXI	10)	1 X 9-16 (SEATED) + 0 (STANDING)
11)	Region: UMGUN	IGUNDLOVU		
12.1	22067622068T00	053103 - NORTHDALE N0.2 – BOMBAY TO FREEDOM SQUAR	E TERM	INAL
	INBOUND FROM	:GHANDI/ MADURAI-IN MADURAI (KPR0024) TO FREEDOM S	QUARE	TERMINAL NO2 –OFF CHURCH (KP0001).
	FROM: GHANDI.	BOMBAY, CHOTA MOTALA (OLD GREYTOWN), BHAMBATHA	GREY	TOWN), CHURCH,
		DM: FREEDOM SQUARE TERMINAL NO 2- OFF CHURCH (KPC		
			50001) 1	O GRANDI/MADURAI-IN MADURAL (KERUU24).
	RESTRICTIONS	YTOWN,OLD GREYTOWN, BOMBAY, GHANDI.		
	OHRTMANN RO. PERMITTED. SECONDARY RC BANGALORE : B BOMBAY : GHAN BOSHOP: CHUR BRANDAW : BON CASSIMJEE CHETTY : BOMB EAST : LONGMA FAILSWORTH GAYSINGH GHANDI : LONGI HARDEV JAIPUR JEWIRIAL : BOM JHANSI JINNAH : SHARJ KRISHNAN : NUL LAHORE : BOMB LONGMARKET : LOTUS : BOMBA MANNING : EAST MYSORE : LAHC NULLIAH : CHET OLD GREYTOWI	OMBAY – JAIPUR IDI – SHARJAH CH - LOOP /BAY – LOTUS AY – NULLAH -LOOP RKET – CHURCH WARKET – SHARJAH BAY – VEERRAPPA AH – SONO LIAH – LOTUS AY – MURSORE MURPHY – EAST Y – HARDEV - ORTHMANN RE – OLD GREYTOWN TY – KRISHNAN V : BOMBAY – MYSORE V:MANCHESTER –NEW GREYTOWN SAY – GHANDI		

		<b>transport</b> Department: Transport Province of KwaZulu-Natal	GAZETTE LGKZNG23-2019-SEP REGION: ALL
12.2	22068T22068T00	053102 - NORTHDALE NO.1 - DUNVERIA TO FREEDOM	SQUARE TERMINAL
	INBOUND: BOME	BAY / REGINA TERMINUS – IN BOMBAY (KPR0004) TO F	REEDOM SQUARE TERMINAL NO- CHURCH (KPC0001).
	FROM BOMBAY,	REGINA, SPRINGVALE, BOMBAY, CHOTA MOTALA (O	D GREYTOWN), BHAMBAHTHA (GREYTOWN), CHURCH.
	OUTBOUND: FRE	EEDOM SQUARE TERMINAL NO. OFF CHURCH (KPC00	01) TO BOMBAY / REGINA TERMINUS – IN BOMBAY (KPC0001).
	FROM OLD MAR	KET, LANGALIBALELE (LONGMARKET), MURPHY, CHU	RCH, BOMBAY, SPRINGVALE, REGINA, BOMBAY.
	ALTERNATIVE R	OUTING.	
	OUTBOUND: A. C	CHURCH, GREYTOWN, OLD GREYTOWN, BOMBAY, SP	RINGVALE, REGINA, BOMBAY.
	RESTRICTIONS.		
	ORHRTMANN RC SECONDARY RC ALLANDALE : KH AMOD : KARACH BAIJOO : ALLANI BOMBAY : BOME BOSHOFF : CHU BUTTERFLY DECCAN : DEHLI DEHLI EAST : CHURCH FAILSWORTH GINGER : OLD G KARACHI KHAN : ALLAND/ KITTY BOYD LONGMARKET : LOOP: BOSHOP MANCHESTER MANNING : BOSI MATTISON NAIDOO : KHAN OHRTHMANN : C OTTOS BLUFF : PASTORAL : BOI ROSEDALE ROYSTON : MAN SIRKHOD : KITT	DAD FROM MANNING AVENUE TO ECHO ROAD. DUTES: IAN - OLD GREYTOWN II - OLD GREYTOWN DALE - NAIDOO DAY/REGINA TERMINUS - SPRINGVALE RCH -LOOP I - OLD GREYTOWN - LOOP REYTOWN - MANCHESTER ALE _ OLD GREYTOWN EAST - MURPHY -EAST HOP - OHRTMAN - OLD GREYTOWN SREYTOWN - MANNING GREYTOWN - MANNING GREYTOWN - MANNING GREYTOWN - MANNING GREYTOWN - MONSTON	WN ROAD FROM MANCHESTER ROAD TO OLD GREYTOWN ROAD, AND IN

		transport Department: Transport Province of KwaZulu-Natal	GAZETTE LGKZNG23-2019-SEP REGION: ALL			
2.3						
2.3						
			EEDOM SQUARE TERMINAL NO2 – OFF CHURCH (KPC0001).			
	FROM BOMBAY, CHURCH.	GANGEA, HIMALAYA, CACTUS, BOMBAY, BALHA	IMBRA, NAIDOO, CHOTA MOTALA (OLD GREYTOWN), BHAMBATHA (GREYTOWN).			
	OUTBOUND: FRI	EEDOM SQUARE TERMINAL NO2 – OFF CHURCH	H (KPC0001) TO BOMBAY/SHAMROCK - IN BOMBAY (KPC00031).			
	FROM OLD MAR BOMBAY.	KET, LANGALIBALELE (LONGMARKET), MURPH,	CHURCH, BHAMBATHA (GREYTOWN), CHOTA MOTALA (OLD GREYTOWN), NAIDOO			
	ALTERNATIVE R	OUTING.				
	OUTBOUND.					
	A. CHURCH, GREYTOWN, OLD GREYTOWN.					
	RESTRICTIONS.					
	SECONDARY RC ADMIRAL AINTREE ALLANDALE : KH AMRITSAR AUGUSTA BALJANDALE : AN BALHAMBRA : B BELFORT : BOUI BERTHA BOUNDARY : BE DEHL : BOMBAY BOUNDARY : BE DEHL : BOMBAY BOUNDARY : BE DEHL : BOMBAY BOUNDARY : BE DEHL : BOMBAY FAILSWORTH FARBREZZE FLAMINGO GANGES : BOUN GHANDH : BALH FARBREZZE FLAMINGO GANGES : BOUN GHANDH : BALH FARBREZZE FLAMINGO GANGES : BOUN GHANDH : BALH MANDA : CAC JUPITER : DRES KHAN : ALLANDD LARKSPUR : BEI LONGMARKET : MANNING : EAST MEDINA : AMRIT MYSORE NAIDO : KHAN OLD GREYTOWI OLD GREYTOWI	IAN – OLD GREYTOWN DALE – NAIDOO OMBAY – BOMBAY NDARY BELFORT – FAIRBREEZE AMBRA – BALHAMBRA CH-LOOP LFORT FAIRBREEZE (MYSORE ER – NORTHDALE PRIMARY - LOOP RKET – CHURCH IDARY – HILALAYA IAMBRA – MYSORE ITHA – LARKSPUR CTUS FAIBREEZE DA – GHANDI ALE – OLD GREYTOWN RTHA GLADIOLA MURPHY – EAST ORTHMANN SAR – BOMBAY - OLD GREYTOWN N : KHAN – NAIDOO V: MANCHESTER - GREYTOWN				

		<b>transport</b> Department: Transport Province of KwaZulu-Natal		GAZETTE LGKZNG23-2019-SEP REGION: ALL
12.4	22068T22068T00	053106 - NORTHDALE N0.4 – OLYMPIA WAY	TO FREEDOM SQUARE TERMINAL	
	INBOUND FROM	: REGINA/RESERVOIR- NORTHDALE PRIMAI	RY SCHOOL ( KPR0017) TO FREEDOM SQU	JARE TERMINAL NO2-OFF CHURCH (KPC000
	FROM REGINA, O	OLYMPIA, DECCAN, BALHAMBRA, NAIDOO, O	CHOTA MOTALA (OLD GREYTOWN), BHAN	IBATHA (GREYTOWN), CHURCH.
	OUTBOUND FRC (KPR00017)	DM: FREEDOM SQUARE TERMINAL NO2 - OF	F CHURCH (KPC0001) TO REGINA/RESER	VOIR – NORTHDALE PRIMARY SCHOOL
		KET, LANGALIBALELE (LONGMARKET), MUF ECCAN, OLYMPIA, REGINA, RESERVOIR, RE		), CHOTA MOTALA (OLD GREYTOWN), NAIDOC
	ALTERNATIVE R	OUTING		
	OUTBOUND A CHURCH, NEW	V GREYTOWN, OLD GREYTOWN.		
	OHRTMAN ROAD PERMITTED. SECONDARY RC	IAN – OLD GREYTOWN		
	BOSHOP: CHUR CORA : DECCAN DAPHINE DECCAN : JUDIT DRESDA : MARIC	CH LOOP I _ LORNELIA TH – OLYMPIA DN OLYMPIA		
	EAST: CHURCH EAST : LONGMA FAILSWORTH JUDITH	_LOOP RKET _ CHURCH		
	KHAN : LONGMA OLD GREYTOWN MANNING: EAST			
	LONGMARKET : LORNELIA MAINING: EAST ( MARION			
		GREYTOWN TULSHI		
	NERINA OLD GREYTOWN OLD GREYTOWN REGINA : RESEV	N : KHAN – BALHAMBRA N: MANCHESTER – NEW GREYTOWN		
	LORNELIA MARION MARTHA : MINEF MINERVA MYSORE : OLD G NAIDOO : KHAN : NERINA OLD GREYTOWN OLD GREYTOWN	RVA – MINERVA GREYTOWN TULSHI – OLD GREYTOWN • : KHAN – BALHAMBRA •: MANCHESTER – NEW GREYTOWN		

	<b>transport</b> Department: Transport <b>Province of KwaZulu-Nata</b> l	GAZETTE LGKZNG23-2019-SEP REGION: ALL
12.5 22068T22068T0	0053107 - NORTHDALE NO.5 – NEWHOLME WA	Y TO FREEDOM SQUARE TERMINAL
INBOUND: MAR	S/PLUTO (KPR0016) TO FREEDOM SQUARE TE	RMINAL NO2 – OFF CHURCH (KPC0001)
FROM MARS, B	OMBAY, NEWHOLME, BALHAMBRA, NAIDOO, C	HOTA MOTALA (OLD GREYTOWN), CHURCH.
OUTBOUND: FF	REEDOM SQUARE TERMINAL NO2 – OFF CHUR	CH (KPC0001) TO MARS/PLUTO (KPX0016)
	RKET, LANGALIBALELE (LONGMARKET), MURP IEWHOLME, BOMBAT, BOMBAY, MARS.	H, CHURCH, BHAMBATHA (GREYTOWN), CHOTA MOTALA (OLD GREYTOWN), NADIOO,
ALTERNATIVE F	ROUTINGS.	
OUTBOUND: A.	CHURCH, GREYTOWN, OLD GREYTOWN.	
RESTRICTIONS	).	
	DING OF PASSENGERS IS PERMITTED ALONG DAD FROM MANNING AVENUE TO ECHO ROAD	GREYTOWN ROAD FROM MANCHERSTER ROAD TO OLD GREYTOWN ROAD AND IN
PLUTO : MARS: BAIJOO : ALLAN BANGALORE : F BEREA : BALHA BOMBAY : KING BOSHOF: CHUF CYPRUS DECCAN : HELE EAST: CHURCH EAST : CHU	HAN -OLD GREYTOWN - TAURUS NDALE : NAIDOO SALBAMBRA - STELLA MBRA - STELLA STON - NEWHOLME 3GT - LOOP ENA - KINGSTON 1-LOOP ARKET : CHURCH ESTA - SILVER CAN SILVER DALE - OLD GREYTOWN N: MANCHESTER - LOOP -ORTHMANN MURPHY - EAST A - BOMBAY -ORTHMANN A - TULSHI THA - MARTHA GREYTOWN - TULSHI I-OLD GREYTOWN OMBAY SILVER N : KHAN - NAIDOO : MANCHESTER - NEW GREYTOWN	

		transport         Department:         Transport         Province of KwaZulu-Natal	GAZETTE LGKZNG23-2019-SEP REGION: ALL
12.6	22068T22068T00	053108 - NORTHDALE NO.6 – KHAN ROAD TO FREEDOM SC	QUARE TERMINAL
	FROM: REGINA /	SPRINGVALE – IN REGINA (KPR0030) TO FREEDOM SQUAF	RE TERMINAL NO2-OFF CHURCH (KPC0001).
	FROM: REGINA,	KHAN, CHOTA MOTALA (OLD GREYTOWN), BHAMBATHA (G	REYTOWN), CHURCH.
	OUTBOUND: FRO	DM FREEDOM SQUARE TERMINAL NO2 -OFF CHURCH (KPC	20001) TO MARS/PLUTO (KPR0016).
	FROM: OLD MAR REGINA.	KET, LANGALIBALELE LONGMARKET), MURPHY, CHURCH,	BHAMBATHA (GREYTOWN), CHOTA MOTALA (OLD GREYTOWN), KHAN,
	ALTRNATIVE RO	UTINGS	
	OUTBOUND		
	A. CHURCH, NEV	GREYTOWN, ROAD, OLD GREYTOWN.	
	RESTRICTIONS		
	OHRTMANN ROX PERMITTED. SPECIAL ROUTE AGNES AKBAR ALLANDALE: KH, AURORA BAJJOC: ALLAND BOSHOP: CHURCH. EAST: CHURCH. CHURCH. EAST: CHURCH. EAST: CHURCH. EAS	D FROM MANNING AVENUE TO ECHO ROAD. ALONG THIS : S: IN - OLD GREYTOWN ALE - OLD GREYTOWN CH - LOOP -LOOP IKET - CHURCH I - NEHRU LE - OLD GREYTOWN MURPH EAST '- ORTHMANN N OLD GREYTOWN OLD GREYTOWN NES - TANJORE : MANCHESTER - NEW GREYTOWN KNOLL : MANCHESTER - NEW GREYTOWN KNOLL	AD FROM MANCHESTER ROAD TO OLD GREYTOWN ROAD, AND IN SECTION OF THE ROUTE, THE LOADING OF PASSENGERS IS NOT
12.7			E OF KWAZULU NATAL ONLY. NO PICKING UP OR SETTING DOWN OF

		<b>transport</b> Department: Transport Province of KwaZulu-Natal		GAZETTE LGKZNG23-2019-SEP REGION: ALL
1)	Application Nur	nber: APP0113629	2)	Gazette Number: LGKZNG23-2019-SEP
3)	Applicant: AAS ID NO. 7501015 <sup>-</sup> Association: NC	83080	4)	Applicant Address: 16 KYLEMORE CLOSE STANMORE PHOENIX 4068
5)	Existing Licence ID NO. NOT APP	B Holder: NOT APPLICABLE PLICABLE	6)	Existing Licence Holder Address: NOT APPLICABLE
7)	Type of applicat	ion: NEW OPERATING LICENCE	8)	Operating Licence Number: NOTAVAILABLE
9)	Vehicle Type: O	THER	10)	1 X 0 (SEATED)
11)	Region: DURBA	N CENTRAL		
12.1	NO.16 KYLEMOF FIRST LOAD THE VEHICLE S' LEFT TO LONGE TURN TEFT TO I RIGHT TO EAST DROP OFF 4 LE. SECOND LOAD FROM PHOENIX HIGHWAY THEN HOUSE NO.127 THEN TURN LEF BATONMORE TO THEN GO BACK	URY THEN TURN LEFT TO GROVEBURRY AT 32 GROV HAYCROFT AT 09 TO PICK UP 2 LEARNERS THEN TURI BURY THEN TURN LEFT TO JOIN PHOENIX HIGHWAY T ARNERS AT PHOENIX MUSLIM SCHOOL. MUSLIM SCHOOL TURN RIGHT TO PHOENIX HIGHWA' TURN RIGHT TO GROVE END DRIVE THEN TURN LEF' THEN PROCEED TO PICK UP 3 LEARNERS AT HOUSE I T TO DROP OFF 4 LEARNERS AT MAHATHAMA PRIMA	VEBURRY TO P N RIGHT TO LO THEN TURN LE Y THEN TURN I T TO KYLEMOF NO.199 THEN T RY SCHOOL TH D STRAIGHT T	ROVE END THEN TURN RIGHT JOIN PHOENIX HIGHWAY THEN TURN ICK UP 2 LEARNERS THEN TURN LEFT TO LONGBURY DRIVE THEN NGBURY DRIVE THEN TURN UNT INTO CROFTBURY THEN TURN FT TO CLAYFIELD THEN TURN RIGHT TO CHARCLAY GARDENS TO RIGHT TO EASTBURY DRIVE THEN TURN LEFT TO PHOENIX 12 THEN TURN RIGHT TO CLOSEMORE TO PICK UP 1 LEARNER AT URN RIGHT TO KYLE MORE THEN TURN LEFT TO GROVE END HEN TURN RIGHT TO GROVE END THEN TURN RIGHT TO O DROP OFF 3 LEARNERS AT MAHATHAMA PRIMARY SCHOOL DROP THEM AT THEIR STATION.

		<b>transport</b> Department: Transport Province of KwaZulu-Natal		GAZETTE LGKZNG23-2019-SEP REGION: ALL
1)	Application Nun	nber: APP0114226	2)	Gazette Number: LGKZNG23-2019-SEP
3)	Applicant: P MC ID NO. 66040650 Association: ISI		4)	Applicant Address: 62 OLD MAIN RD ISIPINGO RAIL DURBAN 4110
5)	Existing Licence ID NO. NOT APP	e <b>Holder:</b> NOT APPLICABLE PLICABLE	6)	Existing Licence Holder Address: NOT APPLICABLE
7)	Type of applicat	ion: NEW OPERATING LICENCE	8)	Operating Licence Number: NOTAVAILABLE
9)	Vehicle Type: M	INIBUS	10)	1 X 15 (SEATED) + 0 (STANDING)
11)	Region: NINGIZI	MU 1		
12.1	2206LS2206LS00053499 - ISIPINGO TO MOBENI ISIPINGO TO MOBENI RANK 32 FROM APPROVED MUNICIPALI RANK A IN ISIPINGO NORTH ONTO OLD MAIN ROAD ISIPINGO, RIGHT ONTO OLD SOUTH COAST ROAD, RIGHT ONTO SOUTH COAST ROAD DIRECT TO APPROVED MUNICIPAL RANK ?32? IN MOBENI DROPPING AND PICKING PASSENGERS AND RETURN.ALTERNATIVE ROUTE:1.2. FROM APPROVED MUNICIPAL RANK ?A? IN ISIPINGO NORTH ONTO OLD MAIN ROAD ISIPINGO RIGHT ONTO POROSPECTON ROAD, LEFT ONTO SOUTH COAST ROAD, DIRECT TO APPROVED MUNICIPAL RANK ?32? IN MOBENI DROPPING AND PICKING PASSENGERS AND RETURN.			
12.2		0053502 - CHARTER SERVICE MOBENI TO POINT WITHIN THE PROVINCE OF KZN	ONLY. NOPICKIN	G UP OR SETTING DOWN OF PASSENGERS EN ROUTE.
12.3	FROM APPROVE COAST ROAD, L			SIPINGO, RIGHT ONTO PROSPECTON ROAD, LEFT ONTO SOUTH TO CROWE ROAD TO CLAIRWOOD HOSPITAL DROPPING AND

	<b>transport</b> Department:         Transport         Province of KwaZulu-Natal		GAZETTE LGKZNG23-2019-SEP REGION: ALL	
1)	Application Number: APP0114266	2)	Gazette Number: LGKZNG23-2019-SEP	
3)	Applicant: NA MDLETSHE ID NO. 4107275420080 Association: ESIKHAWINI TAXI ASSOCIATION	4)	Applicant Address: P O BOX 858 ESIKHAWINI 3887	
5)	Existing Licence Holder: NOT APPLICABLE ID NO. NOT APPLICABLE	6)	Existing Licence Holder Address: NOT APPLICABLE	
7)	Type of application: NEW OPERATING LICENCE	8)	Operating Licence Number: LGKZN0703000459	
9)	Vehicle Type: MINIBUS	10)	1 X 15 (SEATED) + 0 (STANDING)	
11)	Region: UTHUNGULU			
12.1	2207YW2207W300050655 - ESIKHAWINI (MPEMBENI) TO RICHARDS B DEPART ESIKHAWINI TAXI RANK, TURN RIGHT INTO MTHOMBONI RO MPEMBENI (LEXON TEA ROOM), TURN BACK ALONG D887, STRAIGHT PARKWAY), TURN LEFT INTO WEST CENTRAL ARTERIAL, CARRY STF RICHARDSBAY, ALONG THE SAME ROUTE.	AD, CARRY ST I DOWN THE B	10 (P106), PAST MADLANKALA, TURN RIGHT INTO R34 (JOHN ROSS	
12.2	2207YW2207W300050647 - ESIKHAWINI TO RICHARDSBAY			
	DEPART ESIKHAWINI TAXI RANK, TURN LEFT INTO MTHOMBONI ROA DOWN THE B10 (P106), PAST MADLANKALA, TURN RIGHT INTO R34 (J INTO BULLION BOULEVARD, THEN TURN LEFT INTO TAXI CITY RANK	JOHN ROSS PA	RKWAY), TURN LEFT WEST CENTRAL ARTERIAL CARRY STRAIGHT	
12.3	2207YW2207XJ00050654 - ESIKHAWINI TO EMPANGENI LOT 63			
	DEPART ESIKHAWINI RANK, TURN LEFT INTO MTHOMBONI ROAD, ST PARKWAY), STRAIGHT INTO MAIN ROAD, OFF LOADING AT SPEEDY, TOTAL GARAGE, TURN RIGHT INTO MAXWELL STREET, THEN LEFT II	TURN LEFT INT	O PRESIDENT SWART AVENUE, OFF LOADING AT CENTRAL PARK,	
12.4	2207W2207W300050648 - ESIKHAWINI TO RICHARDS BAY VIA ALTON 2. DEPART ESIKHAWINI RANK, LEFT INTO MTHOMBONI ROAD, RIGHT INTO MDLEBE MPUMA (EAST), INTO MELONI (P106), CARRY ON STRAIGHT DOWN THE B10 (P106), PAST MADLANKALA, TURN RIGHT INTO R34 (JOHN ROSS PARKWAY), TURN RIGHT INTO ALUMINA ALLEE, 100 METRES AWAY FROM THE B0AD, OFF LOADING AT BUS STOP (MARINGIN), RETURN. STRAIGHT ACROSS ALUMINA ALLEE, OFF LOADING AT AMALGAMATED, ENGINE GARAGE, IKHWEZI DEPORT BELL, SHELL GARAGE, ZCBF, DOLLAR DRIVE, TURN RIGHT AND LEFT INTO BULLION BOULEVARD AND TURN LEFT INTO TAXI RANK RICHARDSBAY, AND RETURN ALONG THE SAME ROUTE.			
12.5	2207YW2207XJ00050650 - ESIKHAWINI TO EMPANGENI RAIL			
	DEPART ESIKHAWINI RANK, TURN LEFT INTO MTHOMBONI ROAD, CARRY STRAIGHT INTO D1567, TURN RIGHT INTO N2 (FREEWAY), TURN LEFT INTO R34 (JOHN ROSS PARKWAY), STRAIGHT INTO TANNER ROAD, OFF LOADING AT KENTUCKY, POST OFFICE, EMRICMOTORS AND TURN LEFT INTO B RANK, OFF LOADING THEN TURN INTO MAIN ROAD, TURN LEFT AND RIGHT GRANTHAM HIGHWAY, BACK INTO R34, TURN RIGHT INTO MAXWELL STREET, THEN LEFT INTO LOT 63 TAXI RANK, TURN RIGHT INTO N2 (NGOYA X ROADS) STRAIGHT TO EMPANGNI CIRCLE, LEFT INTO TANNER ROAD, THEN RIGHT INTO B-RANK, TURN RIGHT INTO TANNER ROAD, TURN LEFT INTO R34, RIGHT INTO MAXWELL STREET, LEFT INTO LOT 63, TAXI RANK EMPANGENI AND RETURN ALONG THE SAME ROUTE.			
12.6	2207YW2207XJ00050657 - ESIKHAWINI (PORT DUNFORD) TO EMPANO	GENI		
	DEPART ESIKHAWINI RANK TO PORT DUNFORD, ALONG D537 TO KW STRAIGHT TO MASONGO X ROADS, TURN LEFT INTO MDLEBE MPUM MADLANKAL, TURN LEFT INTO R34 (JOHN ROSS PARKWAY), TURN LI MOTORS, LEFT INTO B-RANK, BACK INTO MAIN ROAD, LEFT AND RIG INTO LOT 63 TAXI RANK EMPANGNI, AND RETURN ALONG THE SAME	IA, RIGHT INTO EFT INTO TANN IHT INTO GRAN	MELONI (P106), CARRY STRAIGHT DOWNTHE B10 (P106), PAST	
12.7	2207YW21004R10050659 - ESIKHAWINI TO DURBAN			
	DEPART ESIKHAWINI RANK, CARRY STRAIGHT INTO D1567, TURN LE ROAD, TURN LEFT INTO UMGENI ROAD, TURN RIGHT INTO LEOPOLD STREET, OFF LOADING AT BEREA NEW MARKET DURBAN, RETURN /	STREET, OFF	LOADING AT DURBAN STATION, CARRY STRAIGHT TO MARKET	

	bepartment: Transport		GAZETTE LGKZNG23-2019-SEP REGION: ALL
	Province of KwaZulu-Natal		
1)	Application Number: APP0114434	2)	Gazette Number: LGKZNG23-2019-SEP
3)	Applicant: BB MNGUNI ID NO. 8207260289080 Association: ESIKHAWINI TAXI ASSOCIATION	4)	Applicant Address: P O BOX 1978 ESIKHAWINI 3887
5)	Existing Licence Holder: MS MNGUNI ID NO. 8111015556084	6)	Existing Licence Holder Address: PO BOX 1978 ESIKHAWINI 3887
7)	Type of application: DECEASED TRANSFER AND NEW OPERATII	NG <b>8)</b>	Operating Licence Number: LGKZN0703000063
9)	Vehicle Type: MINIBUS	10)	1 X 13 (SEATED) + 0 (STANDING)
11)	Region: UTHUNGULU		
12.1	2207YW2207W300050655 - ESIKHAWINI (MPEMBENI) TO RICHARDS BAY	Y	
	DEPART ESIKHAWINI TAXI RANK, TURN RIGHT INTO MTHOMBONI ROA MPEMBENI (LEXON TEA ROOM), TURN BACK ALONG D887, STRAIGHT I PARKWAY), TURN LEFT INTO WEST CENTRAL ARTERIAL, CARRY STRA RICHARDSBAY, ALONG THE SAME ROUTE.	DOWN THE B	10 (P106), PAST MADLANKALA, TURN RIGHT INTO R34 (JOHN ROSS
12.2	2207YW2207W300050647 - ESIKHAWINI TO RICHARDSBAY		
	DEPART ESIKHAWINI TAXI RANK, TURN LEFT INTO MTHOMBONI ROAD DOWN THE B10 (P106), PAST MADLANKALA, TURN RIGHT INTO R34 (JO INTO BULLION BOULEVARD, THEN TURN LEFT INTO TAXI CITY RANK R	HN ROSS PA	RKWAY), TURN LEFT WEST CENTRAL ARTERIAL CARRY STRAIGHT
12.3	2207YW2207XJ00050654 - ESIKHAWINI TO EMPANGENI LOT 63		
	DEPART ESIKHAWINI RANK, TURN LEFT INTO MTHOMBONI ROAD, STR PARKWAY), STRAIGHT INTO MAIN ROAD, OFF LOADING AT SPEEDY, TU TOTAL GARAGE, TURN RIGHT INTO MAXWELL STREET, THEN LEFT INT	URN LEFT INT	O PRESIDENT SWART AVENUE, OFF LOADING AT CENTRAL PARK,
12.4	2207YW2207W300050648 - ESIKHAWINI TO RICHARDS BAY VIA ALTON		
	2. DEPART ESIKHAWINI RANK, LEFT INTO MTHOMBONI ROAD, RIGHT II THE B10 (P106), PAST MADLANKALA, TURN RIGHT INTO R34 (JOHN RO: THE ROAD, OFF LOADING AT BUS STOP (MARINGINI), RETURN. STRAIGHT ACROSS ALUMINA ALLEE, OFF LOADING AT AMAL DOLLAR DRIVE, TURN RIGHT AND LEFT INTO BULLION BOULEVARD AN ROUTE.	SS PARKWAY .GAMATED, E	), TURN RIGHT INTO ALUMINA ALLEË, 100 METRES AWAY FROM NGINE GARAGE, IKHWEZI DEPORT BELL, SHELL GARAGE, ZCBF,
12.5	2207YW2207XJ00050650 - ESIKHAWINI TO EMPANGENI RAIL		
	DEPART ESIKHAWINI RANK, TURN LEFT INTO MTHOMBONI ROAD, CAR R34 (JOHN ROSS PARKWAY), STRAIGHT INTO TANNER ROAD, OFF LOA RANK, OFF LOADING THEN TURN INTO MAIN ROAD, TURN LEFT AND R STREET, THEN LEFT INTO LOT 63 TAXI RANK, TURN RIGHT INTO N2 (N TO EMPANGNI CIRCLE, LEFT INTO TANNER ROAD, THEN RIGHT INTO R MAXWELL STREET, LEFT INTO LOT 63, TAXI RANK EMPANGENI AND RE	ADING AT KEN NGHT GRANT GOYA X ROAI B-RANK, TURN	ITUCKY, POST OFFICE, EMRICMOTORS AND TÜRN LEFT INTO B HAM HIGHWAY, BACK INTO R34, TURN RIGHT INTO MAXWELL DS) STRAIGHT I RIGHT INTO TANNER ROAD, TURN LEFT INTO R34, RIGHT INTO
12.6	2207YW2207XJ00050657 - ESIKHAWINI (PORT DUNFORD) TO EMPANGE	ENI	
	DEPART ESIKHAWINI RANK TO PORT DUNFORD, ALONG D537 TO KWA STRAIGHT TO MASONGO X ROADS, TURN LEFT INTO MDLEBE MPUMA MADLANKAL, TURN LEFT INTO R34 (JOHN ROSS PARKWAY), TURN LEF MOTORS, LEFT INTO B-RANK, BACK INTO MAIN ROAD, LEFT AND RIGH INTO LOT 63 TAXI RANK EMPANGNI, AND RETURN ALONG THE SAME F	., RIGHT INTO T INTO TANN IT INTO GRAN	MELONI (P106), CARRY STRAIGHT DOWNTHE B10 (P106), PAST ER ROAD, OFFLOADING AT KENTUCKY, POST OFFICE, EMRIC
12.7	2207YW21004R10050659 - ESIKHAWINI TO DURBAN		
	DEPART ESIKHAWINI RANK, CARRY STRAIGHT INTO D1567, TURN LEF ROAD, TURN LEFT INTO UMGENI ROAD, TURN RIGHT INTO LEOPOLD S STREET, OFF LOADING AT BEREA NEW MARKET DURBAN, RETURN AL	STREET, OFF	LOADING AT DURBAN STATION, CARRY STRAIGHT TO MARKET

2	<b>transport</b> Department:         Transport         Province of KwaZulu-Natal		GAZETTE LGKZNG23-2019-SEP REGION: ALL
1)	Application Number: APP0114445	2)	Gazette Number: LGKZNG23-2019-SEP
3)	Applicant: ND MNCUBE ID NO. 4308035298085 Association: BABANANGO TAXI ASSOCIATION	4)	Applicant Address: P O BOX 28105 MELMOTH 3835
5)	Existing Licence Holder: MNCUBE G ID NO. 4304230326086	6)	Existing Licence Holder Address: P O BOX 28105 MELMOTH 3835
7)	Type of application: DECEASED TRANSFER AND NEW OPERATING LICENCE	8)	Operating Licence Number: LGKZN0803000436
9)	Vehicle Type: MINIBUS	10)	1 X 14 (SEATED) + 0 (STANDING)
11)	Region: ZULULAND		
12.1	2207FP2207BP10047972 - BABANANGO TO DUNDEE		
	FROM BABANANGO TAXI RANK ALONG P250 BECOMING R68 TO NQUTHU, F RETURN ALONG THE SAME ROUTE.	R68 WHIC	CH JOINS WITH R33 AND PROCEED TO DUNDEE TAXI RANK AND
12.2	2207FP2206WA10047973 - BABANANGO TO MANDINI		
	FROM BABANANGO TAXI RANK ALONG R34 JOINING WITH R66 THROUGH E RANK AND RETURN ALONG THE SAME ROUTE.	SHOWE	GINGINDLOVU BECOMING R102 ONTO P415 TO MANDINI TAXI
12.3	2207FP2206RK10047974 - BABANANGO TO PINETOWN		
	FROM BABANANGO TAXI RANK, ALONG R34 TO ITS JUNCTION WITH R66 TH RIGHT ONTO N3 AT SPAGETTI JUNCTION, LEFT M13, RIGHT OLD MAIN ROAD ALONG THE SAME ROUTE.		
12.4	RIGHT ONTO N3 AT SPAGETTI JUNCTION, LEFT M13, RIGHT OLD MAIN ROAD		
12.4	RIGHT ONTO N3 AT SPAGETTI JUNCTION, LEFT M13, RIGHT OLD MAIN ROAD ALONG THE SAME ROUTE.	), RIGHT	MOODIE STREET, RIGHT HILL STREET TAXI RANK AND RETURN
12.4	RIGHT ONTO N3 AT SPAGETTI JUNCTION, LEFT M13,RIGHT OLD MAIN ROAD ALONG THE SAME ROUTE. 2207FP2207J510047976 - BABANANGO TO VRYHEID FROM BABANANGO TAXI RANK,ALONG P573 TO R34 NORTH, P47/1, P34/3, V	), RIGHT	MOODIE STREET, RIGHT HILL STREET TAXI RANK AND RETURN
	RIGHT ONTO N3 AT SPAGETTI JUNCTION, LEFT M13,RIGHT OLD MAIN ROAD ALONG THE SAME ROUTE. 2207FP2207J510047976 - BABANANGO TO VRYHEID FROM BABANANGO TAXI RANK,ALONG P573 TO R34 NORTH, P47/1, P34/3, V STREET,MASON STREET TO RANK AND RETURN ALONG THE SAME ROUTE	), RIGHT (RYHEID	MOODIE STREET, RIGHT HILL STREET TAXI RANK AND RETURN PLAZA RANK STRETCH CRESCENT,MARKET STREET,TRECHT
	RIGHT ONTO N3 AT SPAGETTI JUNCTION, LEFT M13,RIGHT OLD MAIN ROAD ALONG THE SAME ROUTE. 2207FP2207J510047976 - BABANANGO TO VRYHEID FROM BABANANGO TAXI RANK,ALONG P573 TO R34 NORTH, P47/1, P34/3, V STREET,MASON STREET TO RANK AND RETURN ALONG THE SAME ROUTE 2207FP2206Y410047977 - BABANANGO TO MELMOTH	), RIGHT (RYHEID	MOODIE STREET, RIGHT HILL STREET TAXI RANK AND RETURN PLAZA RANK STRETCH CRESCENT,MARKET STREET,TRECHT
12.5	RIGHT ONTO N3 AT SPAGETTI JUNCTION, LEFT M13,RIGHT OLD MAIN ROAD ALONG THE SAME ROUTE. 2207FP2207J510047976 - BABANANGO TO VRYHEID FROM BABANANGO TAXI RANK,ALONG P573 TO R34 NORTH, P47/1, P34/3, V STREET,MASON STREET TO RANK AND RETURN ALONG THE SAME ROUTE 2207FP2206Y410047977 - BABANANGO TO MELMOTH FROM BABANANGO TAXI RANK, ALONG P573 TO R34 SOUTH TO MELMOTH	7RYHEID TAXI RA	MOODIE STREET, RIGHT HILL STREET TAXI RANK AND RETURN PLAZA RANK STRETCH CRESCENT, MARKET STREET, TRECHT NK AND RETURN ALONG THE SAME ROUTE.
12.5	RIGHT ONTO N3 AT SPAGETTI JUNCTION, LEFT M13,RIGHT OLD MAIN ROAD ALONG THE SAME ROUTE. 2207FP2207J510047976 - BABANANGO TO VRYHEID FROM BABANANGO TAXI RANK,ALONG P573 TO R34 NORTH, P47/1, P34/3, V STREET,MASON STREET TO RANK AND RETURN ALONG THE SAME ROUTE 2207FP2206Y410047977 - BABANANGO TO MELMOTH FROM BABANANGO TAXI RANK, ALONG P573 TO R34 SOUTH TO MELMOTH 2207FP2206YW00047978 - BABANANGO TO MAHLABATHINI FROM BABANANGO TAXI RANK, ALONG P573 TO R34 TO JOIN JUNCTION WI	7RYHEID TAXI RA	MOODIE STREET, RIGHT HILL STREET TAXI RANK AND RETURN PLAZA RANK STRETCH CRESCENT, MARKET STREET, TRECHT NK AND RETURN ALONG THE SAME ROUTE.
12.5 12.6	RIGHT ONTO N3 AT SPAGETTI JUNCTION, LEFT M13,RIGHT OLD MAIN ROAD ALONG THE SAME ROUTE. 2207FP2207J510047976 - BABANANGO TO VRYHEID FROM BABANANGO TAXI RANK,ALONG P573 TO R34 NORTH, P47/1, P34/3, V STREET,MASON STREET TO RANK AND RETURN ALONG THE SAME ROUTE 2207FP2206Y410047977 - BABANANGO TO MELMOTH FROM BABANANGO TAXI RANK, ALONG P573 TO R34 SOUTH TO MELMOTH 2207FP2206YW00047978 - BABANANGO TO MAHLABATHINI FROM BABANANGO TAXI RANK, ALONG P573 TO R34 TO JOIN JUNCTION WI P244/-1 TO MAHLABATHINI AND RETURN ALONG THE SAME ROUTE EITHER	), RIGHT RYHEID TAXI RA TH P301 DIRECT	MOODIE STREET, RIGHT HILL STREET TAXI RANK AND RETURN PLAZA RANK STRETCH CRESCENT, MARKET STREET, TRECHT NK AND RETURN ALONG THE SAME ROUTE. INTO ULUNDI AND PROCEED ONTO P52/1 TO ITS JUNCTION WITH FROM ULUNDI OR FROM MAHLABATHINI.
12.5 12.6	RIGHT ONTO N3 AT SPAGETTI JUNCTION, LEFT M13,RIGHT OLD MAIN ROAD         ALONG THE SAME ROUTE.         2207FP2207J510047976 - BABANANGO TO VRYHEID         FROM BABANANGO TAXI RANK,ALONG P573 TO R34 NORTH, P47/1, P34/3, V         STREET,MASON STREET TO RANK AND RETURN ALONG THE SAME ROUTE         2207FP2206Y410047977 - BABANANGO TO MELMOTH         FROM BABANANGO TAXI RANK, ALONG P573 TO R34 SOUTH TO MELMOTH         FROM BABANANGO TAXI RANK, ALONG P573 TO R34 SOUTH TO MELMOTH         FROM BABANANGO TAXI RANK, ALONG P573 TO R34 TO JOIN JUNCTION WI         P244/-1 TO MAHLABATHINI AND RETURN ALONG THE SAME ROUTE EITHER         2207FP2207FQ00047979 - BABANANGO TO NQUTHU         FROM BABANANGO TAXI RANK, ALONG ROAD P573,R34 SOUTH,P250 BECO	), RIGHT RYHEID TAXI RA TH P301 DIRECT	MOODIE STREET, RIGHT HILL STREET TAXI RANK AND RETURN PLAZA RANK STRETCH CRESCENT, MARKET STREET, TRECHT NK AND RETURN ALONG THE SAME ROUTE. INTO ULUNDI AND PROCEED ONTO P52/1 TO ITS JUNCTION WITH FROM ULUNDI OR FROM MAHLABATHINI.
12.5 12.6 12.7	RIGHT ONTO N3 AT SPAGETTI JUNCTION, LEFT M13,RIGHT OLD MAIN ROAD ALONG THE SAME ROUTE. 2207FP2207J510047976 - BABANANGO TO VRYHEID FROM BABANANGO TAXI RANK,ALONG P573 TO R34 NORTH, P47/1, P34/3, V STREET,MASON STREET TO RANK AND RETURN ALONG THE SAME ROUTE 2207FP2206Y410047977 - BABANANGO TO MELMOTH FROM BABANANGO TAXI RANK, ALONG P573 TO R34 SOUTH TO MELMOTH 2207FP2206YW00047978 - BABANANGO TO MAHLABATHINI FROM BABANANGO TAXI RANK, ALONG P573 TO R34 TO JOIN JUNCTION WI P244/-1 TO MAHLABATHINI AND RETURN ALONG THE SAME ROUTE EITHER 2207FP220FQ00047979 - BABANANGO TO NQUTHU FROM BABANANGO TAXI RANK, ALONG ROAD P573,R34 SOUTH,P250 BECO ROUTE.	, RIGHT RYHEID TAXI RA TH P301 DIRECT MING RE	MOODIE STREET, RIGHT HILL STREET TAXI RANK AND RETURN PLAZA RANK STRETCH CRESCENT, MARKET STREET, TRECHT NK AND RETURN ALONG THE SAME ROUTE. INTO ULUNDI AND PROCEED ONTO P52/1 TO ITS JUNCTION WITH FROM ULUNDI OR FROM MAHLABATHINI. 38 ALONG R68 DIRECT TO NQUTHU AND RETURN ALONG THE SAME RECHT JOINING THE N11 NORTH, VOLKRUST, STANDERTON, 3.M2 OFF-RAMP TO HARROW ROAD, ANDERSON STREET, VON
12.5 12.6 12.7	RIGHT ONTO N3 AT SPAGETTI JUNCTION, LEFT M13,RIGHT OLD MAIN ROAD         ALONG THE SAME ROUTE.         2207FP2207J510047976 - BABANANGO TO VRYHEID         FROM BABANANGO TAXI RANK,ALONG P573 TO R34 NORTH, P47/1, P34/3, V         STREET,MASON STREET TO RANK AND RETURN ALONG THE SAME ROUTE         2207FP2206Y410047977 - BABANANGO TO MELMOTH         FROM BABANANGO TAXI RANK, ALONG P573 TO R34 SOUTH TO MELMOTH         FROM BABANANGO TAXI RANK, ALONG P573 TO R34 SOUTH TO MELMOTH         2207FP2206YW00047978 - BABANANGO TO MAHLABATHINI         FROM BABANANGO TAXI RANK, ALONG P573 TO R34 TO JOIN JUNCTION WI         P244/-1 TO MAHLABATHINI AND RETURN ALONG THE SAME ROUTE EITHER         2207FP2207FQ00047979 - BABANANGO TO NQUTHU         FROM BABANANGO TAXI RANK, ALONG ROAD P573,R34 SOUTH,P250 BECO         ROUTE.         2207FP11008Z10047980 - BABANANGO TO JOHANNESBURG         FROM BABANANGO TAXI RANK, ALONG P573,R34 PAST VRYHEID, BLOODRII         BABANANGO TAXI RANK, ALONG P573,R34 PAST VRYHEID, BLOODRII	, RIGHT RYHEID TAXI RA TH P301 DIRECT MING RE	MOODIE STREET, RIGHT HILL STREET TAXI RANK AND RETURN PLAZA RANK STRETCH CRESCENT,MARKET STREET,TRECHT NK AND RETURN ALONG THE SAME ROUTE. INTO ULUNDI AND PROCEED ONTO P52/1 TO ITS JUNCTION WITH FROM ULUNDI OR FROM MAHLABATHINI. 38 ALONG R68 DIRECT TO NQUTHU AND RETURN ALONG THE SAME RECHT JOINING THE N11 NORTH, VOLKRUST, STANDERTON, 3.M2 OFF-RAMP TO HARROW ROAD, ANDERSON STREET, VON
12.5 12.6 12.7 12.8	RIGHT ONTO N3 AT SPAGETTI JUNCTION, LEFT M13,RIGHT OLD MAIN ROAD         ALONG THE SAME ROUTE.         2207FP2207J510047976 - BABANANGO TO VRYHEID         FROM BABANANGO TAXI RANK,ALONG P573 TO R34 NORTH, P47/1, P34/3, V         STREET,MASON STREET TO RANK AND RETURN ALONG THE SAME ROUTE         2207FP2206Y410047977 - BABANANGO TO MELMOTH         FROM BABANANGO TAXI RANK, ALONG P573 TO R34 SOUTH TO MELMOTH         FROM BABANANGO TAXI RANK, ALONG P573 TO R34 SOUTH TO MELMOTH         2207FP2206YW00047978 - BABANANGO TO MAHLABATHINI         FROM BABANANGO TAXI RANK, ALONG P573 TO R34 SOUTH TO MELMOTH         2207FP2207FQ00047978 - BABANANGO TO NQUTHU         FROM BABANANGO TAXI RANK, ALONG P573 TO R34 TO JOIN JUNCTION WI         P244/-1 TO MAHLABATHINI AND RETURN ALONG THE SAME ROUTE EITHER         2207FP2207FQ00047979 - BABANANGO TO NQUTHU         FROM BABANANGO TAXI RANK, ALONG ROAD P573,R34 SOUTH,P250 BECO         ROUTE.         2207FP11008Z10047980 - BABANANGO TO JOHANNESBURG         FROM BABANANGO TAXI RANK, ALONG P573,R34 PAST VRYHEID, BLOODRI'         BALFOUR TO THE JUNCTION WITH N11 WITH THE N3 COMING IN PAST HEID         WILLIGH STREET, TO PLEIN STREET RANK AND RETURN ALONG THE SAME         2207FP12059J10047981 - BABANANGO TO JOHANNESBURG         FROM BABANANGO ALONG R68 THROUGH NQUTHU, BLOOD RIVER AND INT         N11 TO VOLKSRUST TO R23 ALONG RAB INROUGH NQUTHU, BLOOD RIVER AND INT <td>P, RIGHT RYHEID TAXI RA TH P301 DIRECT MING R6 VER, UT SELBER6 ROUTE</td> <td>MOODIE STREET, RIGHT HILL STREET TAXI RANK AND RETURN PLAZA RANK STRETCH CRESCENT,MARKET STREET,TRECHT NK AND RETURN ALONG THE SAME ROUTE. INTO ULUNDI AND PROCEED ONTO P52/1 TO ITS JUNCTION WITH FROM ULUNDI OR FROM MAHLABATHINI. 38 ALONG R68 DIRECT TO NQUTHU AND RETURN ALONG THE SAME RECHT JOINING THE N11 NORTH, VOLKRUST, STANDERTON, 3,M2 OFF-RAMP TO HARROW ROAD, ANDERSON STREET, VON IN THE RESERVE DIRECTION. ALONG THE R34, BYPASS UTRECHT, NEWCASTLE, RIGHT INTO THE</td>	P, RIGHT RYHEID TAXI RA TH P301 DIRECT MING R6 VER, UT SELBER6 ROUTE	MOODIE STREET, RIGHT HILL STREET TAXI RANK AND RETURN PLAZA RANK STRETCH CRESCENT,MARKET STREET,TRECHT NK AND RETURN ALONG THE SAME ROUTE. INTO ULUNDI AND PROCEED ONTO P52/1 TO ITS JUNCTION WITH FROM ULUNDI OR FROM MAHLABATHINI. 38 ALONG R68 DIRECT TO NQUTHU AND RETURN ALONG THE SAME RECHT JOINING THE N11 NORTH, VOLKRUST, STANDERTON, 3,M2 OFF-RAMP TO HARROW ROAD, ANDERSON STREET, VON IN THE RESERVE DIRECTION. ALONG THE R34, BYPASS UTRECHT, NEWCASTLE, RIGHT INTO THE
12.5 12.6 12.7 12.8	RIGHT ONTO N3 AT SPAGETTI JUNCTION, LEFT M13,RIGHT OLD MAIN ROAD         ALONG THE SAME ROUTE.         2207FP2207J510047976 - BABANANGO TO VRYHEID         FROM BABANANGO TAXI RANK,ALONG P573 TO R34 NORTH, P47/1, P34/3, V         STREET,MASON STREET TO RANK AND RETURN ALONG THE SAME ROUTE         2207FP2206Y410047977 - BABANANGO TO MELMOTH         FROM BABANANGO TAXI RANK, ALONG P573 TO R34 SOUTH TO MELMOTH         FROM BABANANGO TAXI RANK, ALONG P573 TO R34 SOUTH TO MELMOTH         2207FP2206YW00047978 - BABANANGO TO MAHLABATHINI         FROM BABANANGO TAXI RANK, ALONG P573 TO R34 TO JOIN JUNCTION WI         P244/-1 TO MAHLABATHINI AND RETURN ALONG THE SAME ROUTE EITHER         2207FP2207FQ00047979 - BABANANGO TO NQUTHU         FROM BABANANGO TAXI RANK, ALONG ROAD P573,R34 SOUTH,P250 BECO         ROUTE.         2207FP11008Z10047980 - BABANANGO TO JOHANNESBURG         FROM BABANANGO TAXI RANK, ALONG P573,R34 PAST VRYHEID, BLOODRI         BALFOUR TO THE JUNCTION WITH N11 WITH THE N3 COMING IN PAST HEID         WILLIGH STREET, TO PLEIN STREET RANK AND RETURN ALONG THE SAME         2207FP12059J10047981 - BABANANGO TO JOHANNESBURG         FROM BABANANGO TAXI RANK, ALONG P573,R34 PAST VRYHEID, BLOODRI         BALFOUR TO THE JUNCTION WITH N11 WITH THE N3 COMING IN PAST HEID         WILLIGH STREET, TO PLEIN STREET RANK AND RETURN ALONG THE SAME         2207FP12059J10047981 - BABANANGO TO JOHANNESBURG	P, RIGHT RYHEID TAXI RA TH P301 DIRECT MING R6 VER, UT SELBER6 ROUTE	MOODIE STREET, RIGHT HILL STREET TAXI RANK AND RETURN PLAZA RANK STRETCH CRESCENT,MARKET STREET,TRECHT NK AND RETURN ALONG THE SAME ROUTE. INTO ULUNDI AND PROCEED ONTO P52/1 TO ITS JUNCTION WITH FROM ULUNDI OR FROM MAHLABATHINI. 38 ALONG R68 DIRECT TO NQUTHU AND RETURN ALONG THE SAME RECHT JOINING THE N11 NORTH, VOLKRUST, STANDERTON, 3,M2 OFF-RAMP TO HARROW ROAD, ANDERSON STREET, VON IN THE RESERVE DIRECTION.
12.5 12.6 12.7 12.8	<ul> <li>RIGHT ONTO N3 AT SPAGETTI JUNCTION, LEFT M13,RIGHT OLD MAIN ROAD ALONG THE SAME ROUTE.</li> <li>2207FP2207J510047976 - BABANANGO TO VRYHEID</li> <li>FROM BABANANGO TAXI RANK,ALONG P573 TO R34 NORTH, P47/1, P34/3, V STREET,MASON STREET TO RANK AND RETURN ALONG THE SAME ROUTE</li> <li>2207FP2206Y410047977 - BABANANGO TO MELMOTH</li> <li>FROM BABANANGO TAXI RANK, ALONG P573 TO R34 SOUTH TO MELMOTH</li> <li>2207FP2206YW00047978 - BABANANGO TO MAHLABATHINI</li> <li>FROM BABANANGO TAXI RANK, ALONG P573 TO R34 TO JOIN JUNCTION WI</li> <li>P244/-1 TO MAHLABATHINI AND RETURN ALONG THE SAME ROUTE EITHER</li> <li>2207FP220FQ00047979 - BABANANGO TO NQUTHU</li> <li>FROM BABANANGO TAXI RANK, ALONG ROAD P573,R34 SOUTH,P250 BECO ROUTE.</li> <li>2207FP11008Z10047980 - BABANANGO TO JOHANNESBURG</li> <li>FROM BABANANGO TAXI RANK, ALONG P573,R34 PAST VRYHEID, BLOODRI'</li> <li>BALFOUR TO THE JUNCTION WITH N11 WITH THE N3 COMING IN PAST HEID WILLIGH STREET, TO PLEIN STREET RANK AND RETURN ALONG THE SAME</li> <li>2207FP12059J10047981 - BABANANGO TO JOHANNESBURG</li> <li>FROM BABANANGO ALONG R68 THROUGH NQUTHU, BLOOD RIVER AND INI N1 TO VOLKSRUST TO R23 ALONG R31 INTO N3, BYPASS HEIDELBERG TO AND RETURN ALONG THE SAME ROUTE.</li> </ul>	VER, UT TAXI RA TH P301 DIRECT MING R6 VER, UT SELBERC FO AND M2 TO I M2 TO I	MOODIE STREET, RIGHT HILL STREET TAXI RANK AND RETURN PLAZA RANK STRETCH CRESCENT,MARKET STREET,TRECHT NK AND RETURN ALONG THE SAME ROUTE. INTO ULUNDI AND PROCEED ONTO P52/1 TO ITS JUNCTION WITH FROM ULUNDI OR FROM MAHLABATHINI. 38 ALONG R68 DIRECT TO NQUTHU AND RETURN ALONG THE SAME RECHT JOINING THE N11 NORTH, VOLKRUST, STANDERTON, 3,M2 OFF-RAMP TO HARROW ROAD, ANDERSON STREET, VON IN THE RESERVE DIRECTION. ALONG THE R34, BYPASS UTRECHT, NEWCASTLE, RIGHT INTO THE HARROW ROAD, TO BREE STREET, TO PLEIN STREET TAXI RANK NOTH, ESHOWE, GINGINDLOVU ONTO THE N2, N2 TO BALLITOVILLE GHT ORDNANCE ROAD, RIGHT ALBERT STREET INTO TAXI RANK
12.5 12.6 12.7 12.8	<ul> <li>RIGHT ONTO N3 AT SPAGETTI JUNCTION, LEFT M13,RIGHT OLD MAIN ROAD ALONG THE SAME ROUTE.</li> <li>2207FP2207J510047976 - BABANANGO TO VRYHEID</li> <li>FROM BABANANGO TAXI RANK,ALONG P573 TO R34 NORTH, P47/1, P34/3, V STREET,MASON STREET TO RANK AND RETURN ALONG THE SAME ROUTE</li> <li>2207FP2206Y410047977 - BABANANGO TO MELMOTH</li> <li>FROM BABANANGO TAXI RANK, ALONG P573 TO R34 SOUTH TO MELMOTH</li> <li>2207FP2206YW00047978 - BABANANGO TO MAHLABATHINI</li> <li>FROM BABANANGO TAXI RANK, ALONG P573 TO R34 SOUTH TO MELMOTH</li> <li>2207FP2206YW00047978 - BABANANGO TO MAHLABATHINI</li> <li>FROM BABANANGO TAXI RANK, ALONG P573 TO R34 TO JOIN JUNCTION WI P244/-1 TO MAHLABATHINI AND RETURN ALONG THE SAME ROUTE EITHER</li> <li>2207FP2207FQ00047979 - BABANANGO TO NQUTHU</li> <li>FROM BABANANGO TAXI RANK, ALONG ROAD P573,R34 SOUTH,P250 BECO ROUTE.</li> <li>2207FP11008Z10047980 - BABANANGO TO JOHANNESBURG</li> <li>FROM BABANANGO TAXI RANK, ALONG P573,R34 PAST VRYHEID, BLOODRI' BALFOUR TO THE JUNCTION WITH N11 WITH THE N3 COMING IN PAST HEID WILLIGH STREET, TO PLEIN STREET RANK AND RETURN ALONG THE SAME</li> <li>2207FP12059J10047981 - BABANANGO TO JOHANNESBURG</li> <li>FROM BABANANGO ALONG R68 THROUGH NQUTHU, BLOOD RIVER AND INI N11 TO VOLKSRUST TO R23 ALONG R68 THROUGH NQUTHU, BLOOD RIVER AND INI N11 TO VOLKSRUST TO R23 ALONG RAD P573, R34 SOUTH TO R66 PAS GLIDE-OFF.ALTERNATIVE:11.1. N2, LEFT M41,LEFT M4, PRINCE ALFRED STF AND RETURN ALONG THE SAME ROUTE.</li> <li>2207FP21004R10047982 - BABANANGO TO DURBAN</li> <li>FROM BABANANGO TAXI RANK ALONG ROAD P573, R34 SOUTH TO R66 PAS GLIDE-OFF.ALTERNATIVE:11.1. N2, LEFT M41,LEFT M4, PRINCE ALFRED STF AT TEACHER CENTRE AND RETURN ALONG THE SAME ROUTE.1.2. N2, LEFT</li> </ul>	VER, UT TAXI RA TH P301 DIRECT MING R6 VER, UT SELBERC FO AND M2 TO I M2 TO I	MOODIE STREET, RIGHT HILL STREET TAXI RANK AND RETURN PLAZA RANK STRETCH CRESCENT,MARKET STREET,TRECHT NK AND RETURN ALONG THE SAME ROUTE. INTO ULUNDI AND PROCEED ONTO P52/1 TO ITS JUNCTION WITH FROM ULUNDI OR FROM MAHLABATHINI. 38 ALONG R68 DIRECT TO NQUTHU AND RETURN ALONG THE SAME RECHT JOINING THE N11 NORTH, VOLKRUST, STANDERTON, 3,M2 OFF-RAMP TO HARROW ROAD, ANDERSON STREET, VON IN THE RESERVE DIRECTION. ALONG THE R34, BYPASS UTRECHT, NEWCASTLE, RIGHT INTO THE HARROW ROAD, TO BREE STREET, TO PLEIN STREET TAXI RANK NOTH, ESHOWE, GINGINDLOVU ONTO THE N2, N2 TO BALLITOVILLE GHT ORDNANCE ROAD, RIGHT ALBERT STREET INTO TAXI RANK

	<b>transport</b> Department:         Transport         Province of KwaZulu-Natal		GAZETTE LGKZNG23-2019-SEP REGION: ALL	
1)	Application Number: APP0114560	2)	Gazette Number: LGKZNG23-2019-SEP	
3)	Applicant: DINGCEBO YAMAMBATHA TRADING AND PROJECTS (PLTD ID NO. 2019/131527/07 Association: BHUKHANANA TAXI ASSOCIATION	T) <b>4)</b>	Applicant Address: PO BOX 8362 EMPANGENI RAIL 3910	
5)	Existing Licence Holder: MN MBATHA ID NO. 5704255239081	6)	Existing Licence Holder Address: PO BOX 8362 EMPANGENI RAIL 3910	
7)	Type of application: NORMAL TRANSFER	8)	Operating Licence Number: LGKZN0703000333	
9)	Vehicle Type: MINIBUS	10)	1 X 15 (SEATED) + 0 (STANDING)	
11)	Region: UTHUNGULU			
12.1	2207XJ2207XJ00135096 - MANCENCE TO EMPANGENI.			
	START AT MANCENCE P235 TURN LEFT AT ESIHLAHLENI THE FOLLOW TH LUWANDA AND TAKE A U- TURN RIGHT AT KHEYIZANA STOP AND GO BAC BACK TO P253.			
	FROM P253 THEN TURN LEFT TO JOIN UP R34 WHERE THEY ONLY DROP OFF. THERE IS NO LOADING DROP QALAKABUSHA, THEN STRAIGHT ALONG R34 ROAD, TURN LEFT INTO BIYELA, OFF LOAD AND TURN RIGHT TO BURNE STREET RIGHT DOWN TO MAXWELL, THEN TURN LEFT TO DOWN TO OLD MAIN ROAD, TO INYANGA MOTORS TURN RIGHT AND PROCEED TO TANNER ROAD, THEN GANS MOTORS SPARES, TURN LEFT TO ZULMENT CENTRE THEY DROP-OFF, NOT LOADING AND TURN BACK TO EMPANGENIA - RANK OFFLOAD AND BACK SAME ROUTE.			
	IN TERMS OF 0235 THE ROAD, ITS WHERE THEY PICK AND DROP AT ALL S ETC, AND AT D312 OF WHICH ALL OF THIS IS A GRAVEL ROAD.	TOPS AS	WELL LUWAMBA, ESIHLAHLENI, EMONDINI, KWAMAJOMELA	

		<b>transport</b> Department: Transport <b>Province of KwaZulu-Natal</b>		GAZETTE LGKZNG23-2019-SEP REGION: ALL
1)	Application Nun	nber: APP0114701	2)	Gazette Number: LGKZNG23-2019-SEP
3)	Applicant: SP K ID NO. 71031004 Association: MA		4)	Applicant Address: PO BOX 14879 SECTION 4 MADADENI KWA-ZULU NATAL 2951
5)	Existing Licence ID NO. NOT APP	e <b>Holder:</b> NOT APPLICABLE PLICABLE	6)	Existing Licence Holder Address: NOT APPLICABLE
7)	Type of applicat	ion: NEW OPERATING LICENCE	8)	Operating Licence Number: 253405
9) 11)	Vehicle Type: M Region: AMAJU		10)	1 X 9-16 (SEATED) + 0 (STANDING)
12.1	2100F521004P10	0057664 - NEWCASTLE TO DUNDEE.		
	TURN RIGHT EN	ITER ALLEN STREET, PROCEED TURN LEFT TO N11 PRO PRUT TURN LEFT TO DUNDEE ENTER LANDMAN STREET	CEED STRA	ENTER VOORTREKKER STREET TURN LEFT TO KIRKLAND STREET, IGHT TURN LEFT TO R621 VIA NDH ENTER PROCEED STRAIGHT ENTER DUNDEE APPROVED TAXI RANK RETURN WITH SAME
12.2	FROM MADADEI VOORTREKKER LEFT INTO N11 I INTERSECTION BP GARAGE ON STRAIGHT VIA M	ROAD PROCEED STRAIGHT TURN RIGHT TO P483 ROAD ' ENTER R34 ROAD PROCEED STRAIGHT TURN LEFT AT B ROAD TO VRYHEID, TURN RIGHT AT CROSS ROADS BEF	T AT ALLEN VIA BLAAUE LOODRIVEF ORE ENTEI PROCEED S	STREET PROCEED STRAIGHT VIA ARBOR PARK SUBURB, TURN NOSCH OSIZWENI TO UTRECHT, TURN RIGHT AT UTRECHT ROAD R ENTER R33 ROAD AND R34 PROCEED STRAIGHT VIA STILWATER RING VRYHEID PROCEED ON R34 ROAD VIA VRYHEID PROCEED TRAIGHT ON R34 ENTER EMPANGENI MAIN ROAD TURN RIGHT AT
12.3	FROM NEWCAS			ENTER VOORTREKKER STREET TURN LEFT AT KIRKLAND STREET, I, TURN LEFT ENTER LADYSMITH APPROVED TAXI RANK RETURN
12.4	2100F52202BQ0	0057623 - NEWCASTLE TO NEWCASTLE (IMPONDO/BAHL	OKAZI)	
	STREET, VIA PIC PROCEED VIA C CHEMSFORD R CHEMPSFORD F SAME ROAD R62	XK N PAY SHOPPING CENTRE, PROCEED STRAIGHT VIA ( ALTEX GARAGE (PETROL), VIA RICHVIEW CIVIC HALL, VI. DAD, VIA FARMERS ASSOCIATION AUCTION SALE, TURN 30AD, PROCEED STRAIGHT. AT CHEMPSFORD DAM, TUP	Capricorn A Babs Sci Right to F RN Right IN KS. Return	JRN LEFT AT GURTHERLAND STREET, TURN RIGHT AT SCOTTS IA HOTEL, ENTER BOUNDARY STREET AT LENOXTON TOWNSHIP, RAP YARD, VIA NCANDU COMBINED SCHOOL, TURN LEFT AT IOAD D502 TO EKUSENI YOUTH DEVELOPMENT CENTRE, ENTER TO ROAD R621 TO BAHLOKAZI HIGH SCHOOL, RETURN WITH THE I WITH THE SAME ROUTE FROM GIJIMA SCHOOL R621, TURN 'PROVED TAXI RANK.
12.5	2100F52202BQ0	0057662 - NEWCASTLE TO NORMANDEEN		
		TLE TAXI RANK EXIT WITH TERMINUS STREET TURN LEF TH ROAD P39 TO NORMANDIEN PICK AND DROP RETURN		HERLAND STREET TURN RIGHT WITH SCOTT STREET TO SAME ROUTE.
12.6	FROM NEWCAS	N11, TURN LEFT TO HELPMEKKAR, TURN TO PETERS RO	OAD, TURN	LEFT TO KIRKLAND STREET, TURN RIGHT ENTER ALLEN STREET, RIGHT TO COLENSE ROAD, TURN LEFT TO R103, ENTER RT TAXI RANK. RETURN WITH THE SAME ROUTE TO NEWCASTLE.
12.7	FROM NEWCAS STREET, TURN I INDUSTRIAL, TU		LEFT TO H	
12.8	FROM NEWCAS KIRKLAND STRE PETERS ROAD,	ET, TURN RIGHT ENTER ALLEN STREET PROCEED STRA TURN RIGHT TO COLENSO ROAD, TURN LEFT TO R103, T GHT TO MNGENI ROAD ENTER APPROVED DURBAN TAXI	IGHT, TURI	TURN RIGHT AT VOORTREKKER STREET, TURN LEFT INTO NRIGHT TO N11, TURN LEFT TO HELPMEKKAR, TURN RIGHT TO TO N3, TURN LEFT TO ALICE STREET, TURN LEFT TO ALBERT NER OF UMNGENI ROAD AND OSBORN ROAD. RETURN WITH THE
12.9	MADADENI TO S FROM MADADEI UTRECHT, TURN RIVER ENTER R STRAIGHT VIA E ENTER R618 RO SAME ROUTE TO	N RIGHT AT UTRECHT ROAD INTERSECTION ENTER R34 I 33 AND R34 TO VRYHEID PROCEED STRAIGHT AT CROSS IHEKUZULU TOWNSHIP ENTER R69 ROAD LOUWSBURG, AD VIA NGOME FOREST, VIA BENEDICT HOSPITAL TO N D MADADENI SECTION 6 AND NEWCASTLE.	ROAD PROO S ROADS BE PROCEED S	LEFT ROAD INTERSECTION ENTER P483 ROAD, VIA OSIZWENI TO CEED STRAIGHT VIA NHLAZADELO SCHOOL, TURN LEFT AT BLOOD FFORE REACHING VRYHEID ON REACHING R34 ROAD PROCEED STRAIGHT VIA DRIEFONTEIN, VIA CORONATION, TURN RIGHT DWN PROCEED STRAIGHT ENTER NONGOMA TAXI RANK, RETURN
12.10	FROM APPROVE KIRKLAND STRE RIGHT INTO P48	ET, TURN RIGHT AT ALLEN STREET PROCEED STRAIGH 13 ROAD VIA OSIZWENI ROAD TO UTRECHT, TURN RIGHT R CROSSROAD PROCEED ACROSS R33 ROAD ENTER P5	T, VIA ARBO AT UTRECI	NUS STREET INTO VOORTREKKER STREET, TURN LEFT AT R PARK SUBURB, TURN LEFT ENTER N11 ROAD THEN TURN HT ROAD INTERSECTION ENTER R34 ROAD. PROCEED STRAIGHT NQUTHU APPROVED TAXI RANK DESTINATION, RETURN SAME
12.11	FROM APPROVE KIRKLAND STRE INTO P483 ROAL BLOOD RIVER P	ET, TURN RIGHT AT ALLEN STREET PROCEED STRAIGH O VIA OSIZWENI TO UTRECHT, TURN RIGHT AT UTRECHT	T, VIA ARBO ROAD INTE D TO NQUT	NUS STREET INTO VOORTREKKER STREET, TURN LEFT AT DR PARK SUBURB. TURN LEFT ENTER N11 ROAD, TURN RIGHT RSECTION ENTER ROAD R34 ROAD. PROCEED STRAIGHT AT HU, TURN LEFT AT KWAGRACE SHOPPING CENTRE PROCEED ETURN SAME ROUTE TO NEWCASTLE.

		transport	GAZETTE
2		Department:	LGKZNG23-2019-SEP
4		Transport Province of KwaZulu-Natal	REGION: ALL
12.12	2100E52207.1510	0057625 - NEWCASTLE (MADADENI 6) TO VRYHEID	
	FROM NEWCAS ACROSS TERMI PROCEED STRA TURN LEFT AT (	TLE TAXI RANK AND FROM MADADÉNI SECTION 6 TO V NUS STREET, INTO VOORTREKKER STREET, TURN LEI AIGHT VIA ARBOR PARK SUBURBS, TURN LEFT ENTER	RYHEID FROM NEWCASTLE TAXI RANK IN NEWCASTLE PROCEED STRAIGHT FT AT KIRKLAND STREET, TURN RIGHT AT ALLAN STREET (MAIN STREET) N11 ROAD PROCEED STRAIGHT, TURN RIGHT INTO P483 PROCEED STRAIGHT NI THE SAME ROAD TO CAVERN ROBOT, TURN LEFT AT ROBOT, ENTER P483 NTERSECTION ENTER R34 ROAD PROCEED.
12.13	2100F571005R1	0057656 - NEWCASTLE TO FRANKFORT	
	AND TURN LEF	FTO ROAD R34 TURN RIGHT TO R103 AND TURN LEFT EET ENTER INTO APPROVED TAXI RANK IN FRANKFOR	
12.14	FROM TAXI RAI STREET, PROCI TURN RIGHT IN STRAIGHT VIA A	EED STRAIGHT TURN RIGHT AT DRAKENSBURG DRIVE TO AMETHYST ROAD PROCEED STRAIGHT TURN RIGH	WNLANDS KER STREET TURN LEFT INTO KIRKLAND STREET, TURN LEFT INTO ALLEN PROCEED STRAIGHT, VIA MONTE VISTA, TURN LEFT INTO AQUAMARINE DRIVE, T AT DRAKENSBURG DRIVE, TURN LEFT INTO VICTORIA ROAD PROCEED IN RIGHT AT ROBOT INTO ALLEN STREET PICK AND DROP TO AND FROM.
12.15	FROM NEWCAS (MAIN STREET) OSIZWENI, UTR INTERSECTION PROCEED ON F	PROCEED STRAIGHT TO ARBOR PARK SUBURB TURN ECHT TURN RIGHT AT UTRECHT ROAD INTERSECTION ENTER R33 AND R34 PROCEED STRAIGHT TO STILWA	US STREET TURN LEFT AT KIRKLAND STREET TURN RIGHT AT ALLEN STREET LEFT ENTER N11 ROAD, PROCEED STRAIGHT TURN RIGHT INTO R483 TO ENTER R34 ROAD PROCEED STRAIGHT TURN LEFT AT BLOODRIVER ROAD TER B9 GARAGE TURN RIGHT AT CROSS ROAD BEFORE REACHING VRYHEID UWSBURG TURN LEFT AT ROAD INTERSECTION ENTER R66 ROAD TO MAGUDU, AXI RANK RETURN SAME ROUTE TO NEWCASTLE.
12.16	FROM NEWCAS ALLEN STREET R621 ROAD TO	PROCEED STRAIGHT TO ARBOR PARK SUBURB, TURN	TAT VOORTREKKER STREET TURN LEFT KIRKLAND STREET, TURN RIGHT INTO I RIGHT INTO N11 ROAD PROCEED STRAIGHT TO BALLENGICH TURN LEFT INTO IGHT ENTER DANNHAUSER TOWN TURN LEFT TO DANNHAUSER APPROVED
12.17	2202BQ2207B50	0057663 - NEWCASTLE TO UTRECHT	
			EFT TO 34 KIRKLAND STREET AND TURN LEFT TO 31 ALLEN STREET AND TURN LEFT TO UTRECHT INTO APPROVED TAXI RANK AND RETURN BACK USING THE
12.18	FROM NEWCAS KIRKLAND STRE STRAIGHT, TUR STRAIGHT, TUR PROCEED STRA	EET, TURN RIGHT AT ALLEN STREET PROCEED STRAIG IN RIGHT INTO P483 VIA OSIZWENI TO UTRECHT, TURN IN LEFT AT BLOOD RIVER ENTER R33 ROAD AND R34 P	IUS STREET INTO VOORTREKKER STREET PROCEED STRAIGHT, TURN LEFT AT IHT VIA ARBOR PARK SUBURB, TURN LEFT ENTER N11 ROAD PROCEED RIGHT AT UTRECHT ROAD INTERSECTION ENTER R34 ROAD PROCEED ROCEED STRAIGHT TO VRYHEID, TURN LEFT AT STILWATER BP GARAGE RIGHT AT KRUGER STREET PROCEED STRAIGHT ENTER PAULPIETERSBURG
12.19	STRAIGHT, TUR N11 ROAD PRO ROAD PROCEE GARAGE PROC	IN LEFT AT KIRKLAND STREET, TURN RIGHT AT ALLEN CEED STRAIGHT, TURN RIGHT INTO P483 VIA OSIZWEN D STRAIGHT, TURN LEFT AT BLOOD RIVER ENTER R33	RAIGHT ACROSS TERMINUS STREET INTO VOORTREKKER STREET PROCEED STREET PROCEED STRAIGHT VIA ARBOR PARK SUBURB, TURN LEFT ENTER II TO UTRECHT, TURN RIGHT AT UTRECHT ROAD INTERSECTION ENTER R34 ROAD AND R34 PROCEED STRAIGHT TO VRYHEID, TURN LEFT AT STILWATER BF RG TURN RIGHT AT KRUGER STREET PROCEED STRAIGHT ENTER E.
12.20	2202BR2100F50	0057611 - MADADENI TO NEWCASTLE	
	RIVERSIDE HOU SECTION 1 RAN PROCEED STRA STATION MADA STATION MADU ENTER ROAD N NEWCASTLE, T	JSING AT FOUR WAY STOP PROCEED STRAIGHT VIA M K PROCEED STRAIGHT, TURN LEFT AT KWAMAVUSO O NIGHT, TURN RIGHT EMBONGOLWENI CHURCH, VIA BP DENI AT ROBOT, TURN RIGHT TO INGAGANE INTERSEC KUSA NEW TOWNSHIP AT KEYWAY MOTORS (MATUKU 11 AND TURN RIGHT INTO ALLEN STREET TO NEWCAS	ND THE RIVERSIDE PROCEED STRAIGHT ON ROAD BETWEEN SECTION 3 AND ETHODIST CHURCH VIA SECTION 1 CLINIC AND TAXI RANK, TURN RIGHT AT CORNER HOUSE PROCEED STRAIGHT, TURN LEFT AT LUTHERAN CHURCH GARAGE, VIA AMAJUBA DISTRICT OFFICE IKHWEZI SECTION AND VIA SAPS DION, TURN RIGHT AT THE ROBOT CROSSING INGAGANE RIVER VIA RAILWAY SA) ROBOT PROCEED STRAIGHT VIA RAILWAY STATION KARBOCHEM, TURN LEF TLE, VIA ABBOR PARK TOWN HOUSES, PROCEED ON ALLEN STREET ENTER RTREKKER STREET PROCEED STRAIGHT ACROSS TERMINUS STREET TAXI
	OR		
	ENGINEERING I KARDBRO TEST TURN RIGHT AT RIGHT INTO VO SAME ROUTE T	NDUSTRY. PROCEED STRAIGHT VIA ENGINE GARAGE. ING STATION, TURN RIGHT ENTER HARDWICK STREE' BP GARAGE AND BRAD LOWS FURNISHERS, INTO ALL ORTREKKER STREET PROCEED STRAIGHT ACROSS TI O MADADENI TOWNSHIP.	DAD VIA EMABHODINI NEWCASTLE TEXTILE INDUSTRIES AND HEAVY VIA FOUR WAY STOP PROCEED STRAIGHT, TURN RIGHT AT ROBOT VIA T, TURN LEFT AT KINGS HOTEL INTO HARDING STREET PROCEED STRAIGHT, LEN STREET PROCEED STRAIGHT, TURN LEFT AT KIRKLAND STREET, TURN ERMINUS STREET ENTER NEWCASTLE APPROVED TAXI RANK. RETURN WITH
12.21	FROM MADADE COLLEGE, MAG KWASBALI TAVI STRAIGHT TO B INGAGANE ROA (MATUKUSA) RO NEWCASTLE IN	ISTRATE OFFICE. OR FROM MADADENI LIBRARY, TURN ERN (BETWEEN 2 AND 3), TURN LEFT METHODIST CHU IP GARAGE, AMAJUBA DISTRICT MUNICIPALITY OFFICI DINTERSECTION. TURN RIGHT AT THE ROBOT CROSS 3BOT PROCEED STRAIGHT TO RAILWAY STATION KAR TO ARBOR PARK TOWN HOUSES, PROCEED ON ALLEN ER STREET PROCEED ACROSS TERMINUS STREET EI	EER WHOLESALE, TURN RIGHT AT ROBOT, AND PROCEED TO AMAJUBA I RIGHT TO ROAD INTERSECTION BETWEEN SECTION 2 AND 3, TURN LEFT TO RCH, PROCEED TO SECTION 1 CLINIC, KHUZANI SHOPPING CENTRE, PROCEED E, IKHWEZI SECTION/POLICE STATION, TURN RIGHT AT ROBOT, TURN RIGHT TO ING INAGAANE RIVER TO MATUKUSA NEW TOWNSHIP AT KEYWAY MOTORS BOCHEM. TURN LEFT ENTER ROAD N11 AND RIGHT INTO ALLEN STREET TO STREET ENTER NEWCASTLE. TURN LEFT AT KIRKLAND STREET, TURN RIGHT ITER APPROVED NEWCASTLE TAXI RANK. RETURN WITH THE SAME ROUTE TO

		<b>transport</b> Department: Transport Province of KwaZulu-Nata	I	GAZETTE LGKZNG23-2019-SEP REGION: ALL
12.22	FROM MADADE BHEKUKUPHIW/ TO KWASBALI T MUNICIPALITY ( ENTER ROAD 04 ENTER RIGHT A TURN RIGHT AT	A RESTAURANT, LEFT AT EHASHINI ST AVERN, TURN LEFT AT METHODIST CI SPFICE, INTO IKHWEZI SECTION, TO M 183 FROM UTRECHT, OSIZWENI TO NE LLEN STREET AT KEYWAY MOTORS P ALLEN STREET TO NEWCASTLE, PRO EED ACROSS TERMINUS STREET ENT	TO NEWCASTLE TTSHENI AMHLOPHE TO ENYOKENI SECTION 3, TUI OP TO ST JOHN CHURCH, TURN RIGHT TOWARDS HURCH, TO CLINIC NO.1 AT SECTION 1 TO SECTION ADADENI POLICE STATION, TURN RIGHT AT ROBO' WCASTLE, TURN RIGHT AT KEYWAY MOTORS TO E ROCEED STRAIGHT, INTO RAILWAY STATION, KAR ICEED ON ALLEN STREET, TURN LEFT AT KIRKLANI ER APPROVED NEWCASTLE TAXI RANK. RETURN V	SHOPRITE CENTRE, RIGHT AT CLINIC NO.7, 41, TURN LEFT AT BP GARAGE, TO AMAJUBA 7, RIGHT AT INGAGANE INTERSECTION ROBOT MABHODI, PROTECTION SERVICE TURN BOCHEM OFF-RAMP TURN LEFT ENTER N11, D STREET, TURN RIGHT AT VOORTREKKER
	STARTING POIN ENTER N11, TUR	IT SAME AS ABOVE BUT AT KEYWAY M RN RIGHT AT ALLEN STREET TO NEWC	IOTORS PROCEED STRAIGHT, TO RAILWAY STATIC CASTLE, PROCEED STRAIGHT INTO ARBOR PARK S RETURN SAME ROUTE TO MADADENI TOWNSHIP.	DN, TO KARBOCHEM OFF-RAMP, TURN LEFT UBURBS PROCEED ALONG TERMINUS
12.23	FROM ZENZELE FOR DEAF, TUR POLICE STATIO TOWNSHIP. AT I AT ROBOT, PRC OFFICE, VIA KHI MADADENI POL PROCEED STRA TEXTILE INDUS' PROCEED TURN KHUZANI SHOPI	N LEFT CLINIC NO.5, SECTION5, VIA N N, TURN RIGHT TO INGAGANE INTERS KEWAY MOTORS (MATUKUSA) ROBOT ICEED. TURN LEFT AT CLINIC 3 SECTIO UZANI SHOPPING CENTER, LEFT AT BI ICE STATION ROBOT, PROCEED STRA NIGHT, TURN AT KEWAY MOTORS INTO TRIES OFFLOAD AND LOAD ALL AROU I LEFT AT CLINIC 3 SECTION 3 VIA KW. PING CENTER, LEFT AT BP GARAGE V	(TEXTILE INDUSTRY) MADADENI HOSPITAL, TURN LEFT AT THOKOZA SH TOBEKO L. P. SCHOOL, TURN LEFT OR RIGHT AMA. ECTION, TURN RIGHT AT THE ROBOT CROSSING II TURN RIGHT AT INTERSECTION BETWEEN 5 AND 2 N3 VIA KWASIBALI TAVERN, TURN LEFT AT METH P GARAGE, VIA MAGISTRATE VIA AMAJUBA DISTRIG IGHT TURN RIGHT INTO P483 ROAD TO MATUKUSA A SIPHEPHE ROAD PROCEED STRAIGHT ENTER A ND TEXTILE INDUSTRIES OR RETURN WITH SAME F ASBALI TAVERN, LEFT AT METHODIST, VIA SECTIO A MAGISTRATES OFFICE VIA AMAJUBA DISTRICT V OR RETURN WITH SAME ROUTE TO APPROVED CH	JUBA COLLEGE, VIA MAGISTRATE OFFICE, VIA VGAGANE RIVER, VIA MATUKUSA NEW 2 TOWARDS BEER WHOLESALE, TURN LEFT ODIST, VIA SECTION I, VIA AMAJUBA DISTRICT CT, VIA IKHWEZI SECTION, TURN RIGHT AT NEW SETTLEMENT (PICK AND DROP) LBERT WESSELS DRIVE TO NEWCASTLE ROUTE TO MADADENI APPROVED TAXI RANK. N 1, VIA AMAJUBA DISTRICT OFFICE, VIA VIA IKHWEZI SECTION, RIGHT AT MADADENI
12.24	FROM BREWER TURN RIGHT AC STRAIGHT, TUR ROAD INTERSE VIA AMAJUBA TI OFFICE PROCEI RAILWAY STATI HOUSES, PROC	ROSS ROAD MOYOMUHLE TAXI RANK N LEFT ZENZELE SHOPPING CENTER CTION SHORT HOMES. VIA CRIPPLE C ECHNOLOGY CENTRE, LEFT ENTER R ED STRAIGHT TO INGAGANE RIVER, V ON, KARBOCHEM, TURN LEFT ENTER EED ON ALLEN STREET ENTER NEWC	) TO NEWCASTLE 'ERN (KWAMSIMANGO), TURN LEFT AT BREWERY, , , TURN RIGHT AT KWADLAMINI CORNER HOUSE BE AT SECTION 5, PROCEED BETWEEN SECTIONS ANI ENTRE VIA EDUCATION (OFFICE CIRCUIT OFFICE) DAD FROM OLD KZT DEPOT, BEER WHOLESALER, ' A MATUKUSA NEW TOWNSHIP. AT KEWAY MOTOR ROAD N11 AND RETURN RIGHT INTO ALLEN STREE ASTLE, TURN LEFT AT KIRKLAND STREET, TURN R TAXI RANK. RETURN WITH SAME ROUTE TO MADAI	ETWEEN HOSPITAL AND SECTION 6, PROCEED D MADADENI HOSPITAL. TURN RIGHT AT ROAD BETWEEN SECTION 5 OPENING VELD, VIA AMAJUBA COLLEGE, VIA MAGISTRATE S (MATUKUSA) ROBOT PROCEED STRAIGHT V ET TO NEWCASTLE, VIA ARBOR PARK TOWN IGHT AT VOORTREKKER STREET, PROCEED
12.25	FROM N SECTIC CLINIC OR RIGH MUZIKAYISE JU BREWERY VIA V CENTRE. AT RO INGAGANE ROB ROAD. VIA LIGH LEFT AT KIRKLA	IT. TURN RIGHT ENTER M SECTION. TH NIOR PRIMARY, TURN RIGHT ENTER L ITIGINIA SUPERMARKET, VIA MADADE BOT TURN RIGHT ENTER MAIN ROAD OT CROSS-OVER INGAGANE RIVER TI T AND TEXTILE INDUSTRIES EMABHOI	HT ENTER P SECTION ENTER ROAD FROM P1 STO JRN RIGHT AT ROAD INTERSECTION VIA DEDANGII SECTION STRAIGHT TURN LEFT ON ROAD BETWE NI LIGHT INDUSTRIES, VIA BINDA HARDWARE MOY P483 FROM NEWCASTLE TO OSIZWENI, BUFFALO F JRN LEFT AT KEYWAY MOTORS ROBOT INTO ASIPI DINI TO NEWCASTLE VIA PROTECTION SERVICE TL IEKKER STREET PROCEED ACROSS TERMINUS ST	FUNDE HIGH SCHOOL, TURN LEFT EN SECTION 7 AND SECTION 6 TO MADADENI 'OMUHLE TAXI RANK AND COMMUNITY 'LATS AND UTRECHT TO NEWCASTLE AT HEPHE ROAD ENTER ALBERT WESSELS JAN RIGHT ALLEN STREET PROCEED TURN
12.26	FROM R-SECTIC VIA ZENZELE SI AMAJUBA TECH SERVICE, TURN ASIPHEPHE RO, ALTERNATIVE F FROM EGESINI SCHOOL, TURN SUPERMARKET AMAJUBA TECH STRAIGHT, VIA I PROTECTION SI	10PPING COMPLEX, VIA MADADENI H NOLOGY CENTRE, TURN LEFT ENTER AD, PROCEED STRAIGHT ENTER ALBE IOUTE SECTION 7 R VIA KHULAKAHLE CRÈCH LEFT AT L POST OFFICE BOX, TURN L , VIA MADADENI HOSPITAL, TURN RIGI NOLOGY, TURN LEFT, ENTER SECTIO KHWEZI STATION, TURN RIGHT AT AS ERVICES, TURN RIGHT, ENTER ALLEN STREET, PROCEED ACROSS TERMIN.	TER ROAD BETWEEN R-SECTION AND SECTION 6, JSPITAL, TURN RIGHT AT INTERSECTION, VIA CRIP SECTION 2, VIA AMAJUBA COLLEGE, VIA MAGISTR OBOT ROAD 483, VIA MATUKUSA NEW SETTLEMEN RT WESSELS ROAD, VIA EMABHODINI TEXTILE ANI HE, VIA MCEBOWOLWAZI PRIMARY SCHOOL, TURN EFT AT HOUSE L597, TURN RIGHT AT MAZULU HIGI HT AT ROAD INTERSECTION, VIA CRIPPLE CENTRE N 2 ROAD, VIA AMAJUBA COLLEGE, VIA MAGISTRAT IPHEPHE ROAD, ENTER ALBERT WESSELS ROAD, STREET, PROCEED STRAIGHT, TURN LEFT AT KIRI AL STREET, ENTER NEWCASTLE APPROVED TAXI F	PLE CENTRE AND VIA CIRCUIT OFFICE, VIA ATES OFFICES AND MADADENI POLICE IT, AT AMATUKUSA ROBOT, TURN RIGHT INTO D LIGHT INDUSTRIES. RIGHT AT MCEBOWOLWAZI PRIMARY H SCHOOL, TURN LEFT AT ZENZELE , VIA EDUCATION CIRCUIT OFFICE, VIA TES OFFICE AND SAPS STATION, PROCEED VIA AMABHODINI PROCEED STRAIGHT, VIA KLAND STREET, TURN RIGHT AT
12.27	LISTER FARM/S THEKU RIVER/B AT MKHULUKHU TURN LEFT AT I ENTERPRISE, T MATERIAL SUPF NEWCASTLE TO ALBERT WESSE RIGHT INTO ALL	UTHELEZI SHOP 1087, VIA HLONIPHAN JLU STORE, TURN RIGHT AT KUSAKUS OKOTHWAYO BRICK BLOCKS, TURN F URN RIGHT AT MADADENI BREWERY 'LY STORE, STRAIGHT MOYOMUHLE T O SSIZWENI UTRECHT- STRAIGHT ACR LS DRIVE OR STRAIGHT, VIA RAILWAN	SIZAMOKUHLE PRIMARY, VIA FAMILY PACK STORE II REST ON THE RIGHT, ENTER P 1 SECTION (MTN / A'SOMETHING XM SECTION, VIA EYAKHO COMPLE RIGHT AT EKHAMDUZE LIQUOR STORE L SECTION, //A VIRGINIA SUPERMARKET, VIA MADADENI LIGHT AXI RANK VIA COMMUNITY CENTRE. AT ROBOT TU OSS INGAGANE RIVER ROBOT TO THE NEXT ROBG ( STATION KARBOCHEM OFF-RAMP, TURN LEFT EN IHT INTO TOWN (ALLEN STREET) TURN LEFT AT KI	ARIAL) BUHLEBOMSHADO SHOP, TURN LEFT X GO STRAIGHT VIA EKUPHAKAMENI STORE, VIA MADODA BUTCHERY AND CAFÉ TEXTILE INDUSTRIES, VIA BINDA BUILDING IRN RIGHT ENTER MAIN ROAD FROM DT VIA KEYWAY MOTORS, RETURN RIGHT TO ITER N11 ABOUT 1 KILOMETER DRIVE TURN

		<b>transport</b> Department:	GAZETTE LGKZNG23-2019-SEP
		Transport Province of KwaZulu-Natal	REGION: ALL
12.28	2202BB2100E50	0057624 - MADADENI TO NEWCASTLE	
	RIGHT ENGULU LEFT AT LOKOT INTERSECTION, AT EYETHU MO' CENTRE ENTER CRIPPLE CENTE MAGISTRATES MATUKUSA NEV EMABHODINI PF VIA KADBRO VE PROCEED STRA TURN LEFT AT H	3ENI ÖR KUSAKUSA ENTER M-SECTION 7 HWAYO BRICK & TILE SUPPLY, TURN RIG ENTER ROAD BETWEEN SECTION 7 (L0 / TORS SPARES. PROCEED STRAIGHT ON ROAD BETWEEN SECTION 5 MADADENI RE, VIA CIRCUIT OFFICE, VIA AMAJUBA TE DFFICE, VIA MADADENI POLICE STATION V SETTLEMENT, TURN RIGHT KEYWAY R ROCEED STRAIGHT VIA ENGINE GARAGE HICLE TESTING ENTER HARDWICK STRE LIGHT, TURN LEFT KINGS HOTEL ENTER I	KHULUKHULU SUPERMARKET, TURN LEFT AT THE CORNER PROCEED STRAIGHT, TURN , VIA EYAKHO SHOPPING COMPLEX PROCEED STRAIGHT VIA EKHAMDUZE STORE, TURN HT AT EKHAMDUZELIQUOR STORE ENTER L SECTION PROCEED, STRAIGHT TURN RIGHT, AT ND SECTION 6, TURN LEFT PROCEED STRAIGHT, VIA AMAZULU HIGH SCHOOL, TURN LEFT 70AD BETWEEN MADADENI HOSPITAL AND SECTION 6, TURN LEFT AT ZENZELE SHOPPING HOSPITAL, PROCEED STRAIGHT TURN RIGHT ENTER ROAD SECTION 5 AND OPEN VELD, VIA CHNOLOGY CENTRE PROCEED STRAIGHT TURN LEFT, VIA AMAJUBA COLLEGE, VIA PROCEED STRAIGHT ACROSS ROBOT, TURN RIGHT ON P483 ROAD, TO NEWCASTLE, VIA DBOT ENTER ASIPHEPHE ROAD PROCEED STRAIGHT ENTER ALBERT WESSELS DRIVE, VIA PROCEED STRAIGHT ACROSS WAY STOP TURN RIGHT AT ROBOT INTO FARADAY STREET, ET, TURN OR PROCEED STRAIGHT, VIA VLAM CRESCENT TURN RIGHT AT HARDWICK STREET IARDING STREET PROCEED STRAIGHT, TURN LEFT. ALLEN STREET PROCEED STRAIGHT, RTREKKER STREET PROCEED STRAIGHT TERMINUS ENTER APPROVED NEWCASTLE TAXI
12.29	FROM KWABES: AND 5), VIA WAI MAGISTRATES ( RAILWAY STATI STATION/NEWC STREET ENTER (ISCOR PTY LTI TURN RIGHT AT RIGHT PROCEE TURN RIGHT TC TURN LEFT ENT ENTER NEWCAS	L TO WALL SHOP, VIA SURGERY, VIA EZI DFFICE, VIA POLICE STATION, TURN RIGI ON, VIA KARBOCHEM, TURN LEFT OR EN ASTLE HIGH SCHOOL, TURN LEFT AT KIR APPROVED NEWCASTLE TAXI RANK. RE ID, TURN OFF. TURN LEFT AT EMATSHENI T-JUNCTION, TURN LEFT AT ROBOT BEE D ON ROAD, VIA SECTION 5, AMAJUBA CC INGAGANE INTERSECTION. AT KEWWAY ER ROAD 11 AND TURN RIGHT INTO ALLE	VIA EGESINI, RIGHT AT ROAD INTERSECTION, RIGHT AT ZENZELE T-JUNCTION (BETWEEN 4 NCWADINI, VIA MAZIBUYE TESTING STATION, LEFT OF RIGHT VIA AMAJUBA COLLEGE, VIA IT AT INGAGANE INTERSECTION AND ROBOT. AT KEYWAY MOORS PROCEED STRAIGHT VIA TER N11 ROAD, TURN RIGHT AT ALLEN STREET, VIA ARBOR PARK, POLICE KLAND STREET, TURN RIGHT AT ALLEN STREET, VIA ARBOR PARK, POLICE URN WITH SAME ROUTE TO MADADENI TOWNSHIP OR FROM BESTER STOP T-DISJUNCTION AMHLOPHE PROCEED STRAIGHT VIA OLD KZT DEPOT, VIA WORLD OF PRAISE CHURCH, R WHOLESALE, ENTER ROAD BETWEEN SECTION 2 EAST AND SECTION 5 WEST, TURN, NULEGE, MAGISTRATES OFFICE AND POLICE STATION PROCEED TO INGAGANE T-JUNCTION, NOTORS (MATUKUSA) ROBOT PROCEED STRAIGHT VIA RAILWAY STATION KARBOCHEM, IN STREET TO NEWCASTLE. VIA ARBOR PARK TOWN HOUSES, PROCEED ON ALLEN STREET FURN RIGHT AT VOORTREKKER STREET PROCEED ACROSS TERMINUS STREET ENTER
12.30	FROM KWAHOF RIVERSIDE HOL SECTION 1 RAN PROCEED STRA STATION MADA NEW TOWNSHIF AND TURN RIGH LEFT AT KIRKLA SAME ROUTE TI TEXTILE INDUS RIGHT AT ROBO PROCEED STRA STREET, TURN F	ISING AT FOUR WAY STOP PROCEED STI K PROCEED STRAIGHT TURN LEFT AT KV IGHT TURN RIGHT AT EMBONGOLWENI ( DENI AT ROBOT TURN RIGHT TO INGAGA AT KEYWAY MOTORS (MASTUKUSA) RC IT INTO ALLEN STREET TO NEWCASTLE, ND STREET, TURN RIGHT AT VOORTHEK D MADADENI TOWNSHIP. TURN RIGHT AT FRIES AND HEAVY ENGINEERING INDUST IT VIA KARDBRO TESTING STATION, TURN IGHT, TURN RIGHT AT BP GARAGE AND E	TO MADADENI TOWNSHIP HOUSING AND THE RIVERSIDE PROCEED STRAIGHT ON ROAD BETWEEN SECTION 3 AND AIGHT VIA METHODIST CHURCH VIA SECTION 1 CLINIC AND TAXI RANK, TURN RIGHT AT IAMAVUSO CORNER HOUSE PROCEED STRAIGHT TURN LEFT AT LUTHERAN CHURCH HURCH, VIA BE GARAGE VIA AMAJUBA DISTRICT OFFICE IKHWEZI SECTION AND VIA SAPS VE INTERSECTION, TURN RIGHT AT THE ROBOT CROSSING INGAGANE RIVER VIA MATUKUSA BOT PROCEED STRAIGHT VIA RAILWAY STATION KARBOCHEM, TURN LEFT ENTER ROAD N11 VIA ARBOR PARK TOWN HOUSES, PROCEED ON ALLEN STREET ENTER NEWCASTLE, TURN KER STREET PROCEED STRAIGHT ACROSS TERMINUS STREET TAXI RANK RETURN WITH KEYWAY MOTORS ROBOT INTO ALBERT WESSWLS ROAD VIA EMABHODIN(NEWCASLE RY), PROCEED STRAIGHT ENGEN GARAGE VIA FOUR WAY STOP PROCEED STRAIGHT, TURN RIGHT ENTER HARDWICK STREET, TURN LEFT AT KINGS HOTEL INTO HARDING STREET RADROWS FURTHERS, INTO ALLEN STREET PROCEED STRAIGHT, TURN STRAIGHT ACROSS TERMINUS STREET PROCEED STRAIGHT, TAXI RANK RICKLANDS EED STRAIGHT ACROSS TERMINUS STREET PROCEED STRAIGHT, AND AND STRAIGHT ACROSS TERMINUS STREET PROCEED STRAIGHT, ANK RICKLANDS EED STRAIGHT ACROSS TERMINUS STREET PROCEED AXI RANK
12.31	2202BR2202BR0	0057620 - MADADENI (JOBSTOWN / EMA	SONDEZA) TO MADADENI
	PRIMARY SCHO VIA ISCOR HOS PROCEED STRA MASONDEZA. AI CLINIC, TURN R SECTION 1 TAXI	OL, PROCEED ACROSS THEKU RIVIA MA: TEL (INGQAYI HOSTEL) PROCEED STRAIC IGHT TURN LET SHOPRITE CHECKERS LTERNAIVE ROUTE FROM KWAMDLALOS IGHT AT ROAD INTERSECTION PROCEED RANK VIA EKHUZANI, VIA EMBONGOLWE CCEED STRAIGHT ENTER MAGISTRATE A	IOAD D1335, VIA ZUKA TRUST FARM, TURN LEFT JOBSTOWN SCHOOL AND ISIKHALISEZWE S. SKRAAL PROCEED STRAIGHT, ENTER SECTION MADADENI, TURN RIGHT AT ISCOR HOSTEL, HIT TURN LEFT AT EMATSHENI AMHLOPHE, TURN RIGHT AT CORNER HOUSE KWAMDLALOSE ENTER CHECKERS APPROVED TAXI RANK OFF-LOAD AND RETURN WITH SAME ROUTE TO E CORNER HOUSE PROCEED STRAIGHT VIA CHECKERS SHOPPING CENTER, VIA SECTION 3 STRAIGHT VIA KWASIBALI TURN LEFT AT METHODIST CHURCH PROCEED STRAIGHT VIA KIN, VIA BP GARAGE, VIA IKHWEZI SECTION, VIA MADADENI POLICE STATION AT THE ROBOT ND WELFARE OFFICE PARKING AND LOAD / OFFLOAD. RETURN THE SAME ROUTE TO
12.32	2202BR2202BR0	0057621 - MADADENI TO MADADENI (SIBI	IASHA KILBARCHAN)
		TLE TAXI RANK, TURN LEFT INTO TERMII IT AT ALLEN STREET.	NUS STREET, TURN RIGHT AT VOORTREKKER STREET, TURN LEFT AT KIRKLAND STREET,
	ALTERNATIVE.		
	HOSPITAL NEW VILLAGE RETUR INGAGANE ROA PROCEED STRA	CASTLE PRISON TURN RIGHT INTO ALLEI IN SAME ROUTE ACROSS N11, LEFT INTO D, TURN LEFT TO KILBARCHEN GOLF CLI	US STREET, TURN LEFT AT SUTHERLAND STREET, TURN LEFT AT HOSPITAL VIA PROVINCIAL I STREET, PROCEED TURN RIGHT INTON11 LADYSMITH ROAD, TURN RIGHT TO INDIAN KILBARCHEN VILLAGE, TURN LEFT AT ATH AVENUE RETURN SAME ROUTE TURN LEFT INTO JB RETURN SAME ROUTE TURN LEFT, AT BUTHELEZI STREET VIA OLD POWERSTATION. .EFT INTO INGAGANE CLUB INTO 3RD AVENUE AT INGAGANE TOWNSHIP OFFICE RETURN
	ALTERNATIVE.		
	STREET, PROCE HOSPITAL STRE ROAD TO MADA PROCEED STRA	EED STRAIGHT TURN LEFT AT SUTHERLA ET PROCEED STRAIGHT TURN RIGHT AL DENI, OSIZWENI AND UTRECHT, TURN RI IGHT ENTER VEZIBUHLE SETTLEMENT (I	SS TERMINUS STREET, TURN LEFT AT VOORTREKKER STREET, TURN RIGHT AT KIRKLAND ND STREET VIA PICK N PAY SHOPPING CENTER VIA TECHNIKON SA. TURN LEFT AT LEN STREET VIA ARBOR PARK SUBURB, TURN LEFT ENTER NI 1 TURN RIGHT INTO P483 GHT KARBOCHEM VIA KARBOCHEM PROCEED STRAIGHT VIA ROY POINT CEMETERY, KNOWN AS EMPONGPONGWENI) RETURN WITH THE SAME ROUTE TO NEWCASTLE I RIGHT TO BALLANGEIGCH AND RETURN AND TURN LEFT TO VEZIBUHLE.
12.33	FROM MADADE	0057631 - MADADENI TO ALL SECTIONS NI SHOPRITE SHOPPING CENTRE TO ALL PRITE SHOPPING CENTRE.	SECTIONS WITHIN MADADENI TOWNSHIP. PICK AND DROP TO AND FROM AND TURN TO

		<b>transport</b> Department: Transport Province of KwaZulu-Nat	al	GAZETTE LGKZNG23-2019-SEP REGION: ALL
12.34	FROM MADADE MUNICIPALITY C METHODIST CHI AT KWAMABOYA CLINIC, AND PRO SHOPPING CEN AMAZULU HIGH TURN RIGHT AT TURN RIGHT AT MILE STOP, VIA QHUBIMFUNDO HLANGANANI SH (OSIZWENI) ANC HOMES HOUSIN THE THIRD ROA HOUSE, VIA 5 ST	DFFICES. TURN RIGHT AT BP GARAG URCH. SECTIONS 1 PROCEED STRAI VIA EHASHINI STOP. VIA ST HOHN DCEED VIA MADADENI LIBRARY, VIA TER, TURN RIGHT AND TURN LEFT V SCHOOL, TURN RIGHT AT ROAD INT MADADENI BREWERY VIA MOYOMU BLAAUBOSCH AREA, TURN RIGHT A S. P. SCHOOL AND VIA XOLANI HIGH HOPPING CENTRE, PROCED STRAI 0 S.A.P.S. STATION, TURN LEFT PRO G, TURN RIGHT AT MATSHEKETSHE D FROM KHUZANI SHOPPING CENTRE D FROM KHUZANI SHOPPING CENTRE D FROM KHUZANI SHOPPING CENTRE	AGISTRATE OFFICE, MADADENI TOWNSHIP, TURN IS PROCEED STRAIGHT VIA IMBONGOLWENI CHUP IGHT AT FOUR WAY STOP ON ROAD BETWEEN RIV CHURCH, TURN RIGHT AT CHECKERS SHOPPING BEER WHOLESALE DEPORT, VIA MAZIBUYE TEST VIA MADADENI HOSPITAL ROAD BETWEEN SECTIO ISSECTION (ROAD BETWEEN SECTION 6 AND SE HILE TAXI RANK, TURN LEFT AT THE ROBOT ENTE I SCHOL. TURN RIGHT AT KWAMASHU STOP. TUF GHT, TURN RIGHT AT ROAD INTERSECTION VIA OS CEED STRAIGHT TO TOP TANK, TURN LEFT KWAM NI SECTION, VIA KWA BOB SHOPPING CENTEE, AN RI, STORN, VIA KWA BOB SHOPPING CONTEE, AN RI, SURN NIA KWAMAKHANYA SHOPPING IZWENI, AND TURN RIGHT AT T. V. LIQUOR STORE. DMPINI RETURN SAME ROUTE TO MADADENI TOW	ACH, VIA KHUZANI SHOPPING CENTRE VIA /ERSIDE HOUSES AND SECTION 3, TURN LEFT AT ING STATION. PROCEED STRAIGHT, AT ZENZELE N 6 AND MADADENI HOSPITAL, TURN LEFT AT CTION7), VIA MADODA SHOPPING ENTERPRISE, R ROAD TO OSIZWENI AND UTRECHT VIA NINE INSHIP (SOUTH), PROCEED STRAIGHT VIA RN LEFT AT MPHAZIMA RESTAURANT AND SIZWENI BUSINESS ARE, VIA POST OFFICE BHOKO (SAND SUPPLY DEPORT) VIA LONG ND MASKOPHASINI, TURN LEFT AT DEPOT. ON ENTER, TURN RIGHT AT KWA VILAKAZI CORNER PROCEED STRAIGHT VIA KAKALASPAN AREA
12.35	FROM NEWCAS		KER AND TURN LEFT 34 KIRKLAND STREET AND T CGRAVEL ROAD R722 AND TURN RIGHT R N5 AND E ROUTE.	
12.36	FROM NQUTHU KAREL LANDMA	N STREET, JOINING R68 AND PROCE	(R68), LEFT INTO R33 TO DUNDEE, PASSING THRC EED ALONG R68, BYPASSING GLENCOE, LEFT INTC EDS TO ILLING ROAD TAXI RANK AND RETURN AL	D ALONG N11-2 TO LADYSMITH. AT THE FIRST

		<b>transport</b> Department: Transport Province of KwaZulu-Natal		GAZETTE LGKZNG23-2019-SEP REGION: ALL
1)	Application Nu	nber: APP0114703	2)	Gazette Number: LGKZNG23-2019-SEP
3)	Applicant: SP k ID NO. 7103100 Association: M		4)	Applicant Address: PO BOX 14879 MADADENI KWA-ZULU NATAL 2951
5)	Existing Licenc ID NO. NOT API	e Holder: NOT APPLICABLE PLICABLE	6)	Existing Licence Holder Address: NOT APPLICABLE
7) 9) 11)	Type of applica Vehicle Type: M Region: AMAJU		8) 10)	Operating Licence Number: 252673 1 X 9-16 (SEATED) + 0 (STANDING)
12.1		0057664 - NEWCASTLE TO DUNDEE.		
	TURN RIGHT EN VIA HUTTERNS ROUTE TO NEW	ITER ALLEN STREET, PROCEED TURN LEFT TO N11 PRUT TURN LEFT TO DUNDEE ENTER LANDMAN ST CASTLE.	PROCEED STRA	ENTER VOORTREKKER STREET TURN LEFT TO KIRKLAND STREET, IGHT TURN LEFT TO R621 VIA NDH ENTER PROCEED STRAIGHT ENTER DUNDEE APPROVED TAXI RANK RETURN WITH SAME
12.2	FROM MADADE VOORTREKKEF LEFT INTO N11 INTERSECTION BP GARAGE ON STRAIGHT VIA I	STREET, TURN LEFT AT KIRKLAND STREET, TURN ROAD PROCEED STRAIGHT TURN RIGHT TO P483 F ENTER R34 ROAD PROCEED STRAIGHT TURN LEFT ROAD TO VRYHEID, TURN RIGHT AT CROSS ROAD	RIGHT AT ALLEN ROAD VIA BLAAUE FAT BLOODRIVEF IS BEFORE ENTEI REA PROCEED S	I RANK PROCEED ACROSS TERMINUS STREET INTO STREET PROCEED STRAIGHT VIA ARBOR PARK SUBURB, TURN BOSCH OSIZWENI TO UTRECHT, TURN RIGHT AT UTRECHT ROAD & ENTER R33 ROAD AND R34 PROCEED STRAIGHT VIA STILWATER RING VRYHEID PROCEED ON R34 ROAD VIA VRYHEID PROCEED TRAIGHT ON R34 ENTER EMPANGENI MAIN ROAD TURN RIGHT AT UTE TO MADADENI SECTION 6 NEWCASTLE.
12.3	FROM NEWCAS			ENTER VOORTREKKER STREET TURN LEFT AT KIRKLAND STREET, T, TURN LEFT ENTER LADYSMITH APPROVED TAXI RANK RETURN
12.4	2100F52202BQ0	0057623 - NEWCASTLE TO NEWCASTLE (IMPONDO/	BAHLOKAZI)	
	STREET, VIA PI PROCEED VIA ( CHEMSFORD R CHEMPSFORD SAME ROAD R6	CK N PAY SHOPPING CENTRE, PROCEED STRAIGHT ALTEX GARAGE (PETROL), VIA RICHVIEW CIVIC HA DAD, VIA FARMERS ASSOCIATION AUCTION SALE, T ROAD, PROCEED STRAIGHT. AT CHEMPSFORD DAM	T VIA CAPRICORN LLL, VIA BABS SCF TURN RIGHT TO F A, TURN RIGHT IN WORKS. RETURN	JRN LEFT AT GURTHERLAND STREET, TURN RIGHT AT SCOTTS IA HOTEL, ENTER BOUNDARY STREET AT LENOXTON TOWNSHIP, 3AP YARD, VIA NCANDU COMBINED SCHOOL, TURN LEFT AT AOAD D502 TO EKUSENI YOUTH DEVELOPMENT CENTRE, ENTER ITO ROAD R621 TO BAHLOKAZI HIGH SCHOOL. RETURN WITH THE I WITH THE SAME ROUTE FROM GIJIMA SCHOOL R621, TURN PROVED TAXI RANK.
12.5	2100F52202BQ0	0057662 - NEWCASTLE TO NORMANDEEN		
		TLE TAXI RANK EXIT WITH TERMINUS STREET TURI TH ROAD P39 TO NORMANDIEN PICK AND DROP RE		HERLAND STREET TURN RIGHT WITH SCOTT STREET TO SAME ROUTE.
12.6	FROM NEWCAS	) N11, TURN LEFT TO HELPMEKKAR, TURN TO PETE	ERS ROAD, TURN	LEFT TO KIRKLAND STREET, TURN RIGHT ENTER ALLEN STREET, RIGHT TO COLENSE ROAD, TURN LEFT TO R103, ENTER RT TAXI RANK. RETURN WITH THE SAME ROUTE TO NEWCASTLE.
12.7	FROM NEWCAS STREET, TURN INDUSTRIAL, TU	RIGHT ENTER ALLEN STREET, TURN LEFT TO N11, "	TURN LEFT TO HI , TURN LEFT TO (	ENTER VOORTREKKER STREET, TURN LEFT TO KIRKLAND ELPMEKKAR ROAD, TURN RIGHT TO PETERS ROAD THROUGH CHURCH STREET, TURN LEFT TO EAST STREET ENTER IEWCASTLE.
12.8	FROM NEWCAS KIRKLAND STRI PETERS ROAD,	EET, TURN RIGHT ENTER ALLEN STREET PROCEED TURN RIGHT TO COLENSO ROAD, TURN LEFT TO R GHT TO MNGENI ROAD ENTER APPROVED DURBAN	STRAIGHT, TURI 103, TURN LEFT	TURN RIGHT AT VOORTREKKER STREET, TURN LEFT INTO N RIGHT TO N11, TURN LEFT TO HELPMEKKAR, TURN RIGHT TO TO N3, TURN LEFT TO ALICE STREET, TURN LEFT TO ALBERT NER OF UMNGENI ROAD AND OSBORN ROAD. RETURN WITH THE
12.9	MADADENI TO S FROM MADADE UTRECHT, TUR RIVER ENTER F STRAIGHT VIA E ENTER R618 R0	N RIGHT AT UTRECHT ROAD INTERSECTION ENTER 33 AND R34 TO VRYHEID PROCEED STRAIGHT AT ( 3HEKUZULU TOWNSHIP ENTER R69 ROAD LOUWSB	R34 ROAD PROC CROSS ROADS BE URG, PROCEED S	LEFT ROAD INTERSECTION ENTER P483 ROAD, VIA OSIZWENI TO CEED STRAIGHT VIA NHLAZADELO SCHOOL, TURN LEFT AT BLOOD FFORE REACHING VRYHEID ON REACHING R34 ROAD PROCEED STRAIGHT VIA DRIEFONTEIN, VIA CORONATION, TURN RIGHT OWN PROCEED STRAIGHT ENTER NONGOMA TAXI RANK, RETURN
12.10	FROM APPROV KIRKLAND STRI RIGHT INTO P44	EET, TURN RIGHT AT ALLEN STREET PROCEED STR 33 ROAD VIA OSIZWENI ROAD TO UTRECHT, TURN F R CROSSROAD PROCEED ACROSS R33 ROAD ENT	AIGHT, VIA ARBO	NUS STREET INTO VOORTREKKER STREET, TURN LEFT AT DR PARK SUBURB, TURN LEFT ENTER N11 ROAD THEN TURN HT ROAD INTERSECTION ENTER R34 ROAD, PROCEED STRAIGHT NQUTHU APPROVED TAXI RANK DESTINATION, RETURN SAME
12.11	FROM APPROV KIRKLAND STRI INTO P483 ROA BLOOD RIVER F	EET, TURN RIGHT AT ALLEN STREET PROCEED STR D VIA OSIZWENI TO UTRECHT, TURN RIGHT AT UTR	AIGHT, VIA ARBC ECHT ROAD INTE 4 ROAD TO NQUT	NUS STREET INTO VOORTREKKER STREET, TURN LEFT AT OR PARK SUBURB. TURN LEFT ENTER N11 ROAD, TURN RIGHT ERSECTION ENTER ROAD R34 ROAD. PROCEED STRAIGHT AT HU, TURN LEFT AT KWAGRACE SHOPPING CENTRE PROCEED ETURN SAME ROUTE TO NEWCASTLE.

transport GAZETTE Department: LGKZNG23-2019-SEP Transport **REGION: ALL** Province of KwaZulu-Natal 2100F52207J510057625 - NEWCASTLE (MADADENI 6) TO VRYHEID FROM NEWCASTLE TAXI RANK AND FROM MADADENI SECTION 6 TO VRYHEID FROM NEWCASTLE TAXI RANK IN NEWCASTLE PROCEED STRAIGHT ACROSS TERMINUS STREET, INTO VOORTREKKER STREET, TURN LEFT AT KIRKLAND STREET, TURN RIGHT AT ALLAN STREET (MAIN STREET) PROCEED STRAIGHT VIA ARBOR PARK SUBURBS, TURN LEFT ENTER N11 ROAD PROCEED STRAIGHT, TURN RIGHT INTO P483 PROCEED STRAIGHT TURN LEFT AT CAVERN ROBOT TO (PICK UP POINT) SECTION 6 RETURN THE SAME ROAD TO CAVERN ROBOT, TURN LEFT AT ROBOT, ENTER P483 ROAD, VIA OSIZWENI TO UTRECHT, TURN RIGHT AT UTRECHT ROAD INTERSECTION ENTER R34 ROAD PROCEED. 12.12 12.13 2100F571005R10057656 - NEWCASTLE TO FRANKFORT FROM NEWCASTLE TAXI RANK EXIT WITH VOORTREKKER STREET AND TURN LEFT TO 34 KIRKLAND STREET AND TURN LEFT TO 31 ALLEN STREET AND TURN LEFT TO ROAD R34 TURN RIGHT TO R103 AND TURN LEFT TO R34 ENTER WITH BACK STREET FRANKFORT WITH RIGHT AND TURN RIGHT NAMAHADI STREET ENTER INTO APPROVED TAXI RANK IN FRANKFORT AND RETURN USING THE SAME ROUTE. 2202B02100F500057632 - NEWCASTLE TAXI RANK TO NEWCASTLE TOWNLANDS FROM TAXI RANK INTO TERMINUS STREET TURN LEFT AT VOORTREKKER STREET TURN LEFT INTO KIRKLAND STREET, TURN LEFT INTO ALLEN STREET, PROCEED STRAIGHT TURN RIGHT AT DRAKENSBURG DRIVE PROCEED STRAIGHT, VIA MONTE VISTA, TURN LEFT INTO AQUAMARINE DRIVE, TURN RIGHT INTO AMETHYST ROAD PROCEED STRAIGHT TURN RIGHT AT DRAKENSBURG DRIVE, TURN LEFT INTO VICTORIA ROAD PROCEED STRAIGHT VIA AMAJUBA LODGE, CHECKERS SHOPPING CENTRE, TURN RIGHT AT ROBOT INTO ALLEN STREET PICK AND DROP TO AND FROM. 12.14 RETURN WITH SAME ROUTE TO NEWCASTLE TAXI RANK. 2202BQ2100HB10057641 - NEWCASTLE TO PONGOLA FROM NEWCASTLE TAXI RANK PROCEED STRAIGHT ACROSS TERMINUS STREET TURN LEFT AT KIRKLAND STREET TURN RIGHT AT ALLEN STREET 12.15 MAIN STREET PROCEED STRAIGHT TO ABBOR PARK SUBURB TURN LEFT ENTER N11 ROAD, PROCEED STRAIGHT TURN RIGHT INTO PA83 TO OSIZWENI, UTRECHT TURN RIGHT AT UTRECHT ROAD INTERSECTION ENTER R34 ROAD PROCEED STRAIGHT TURN RIGHT INTO PA83 TO INTERSECTION ENTER R33 AND R34 PROCEED STRAIGHT TO STILWATER BP GARAGE TURN RIGHT AT COSS ROAD BEFORE REACHING VRYHEID PROCEED ON R34 TO BHEKZULU TOWNSHIP ENTER R69 ROAD TO LOUWSBURG TURN LEFT AT ROAD INTERSECTION ENTER R66 ROAD TO MAGUDU, TURN LEFT ENTER N2 ROAD PROCEED STRAIGHT ENTER PONGOLA TAXI RANK RETURN SAME ROUTE TO NEWCASTLE. 2202B02202B000057642 - NEWCASTLE TO DANNHAUSER FROM NEWCASTLE TAXI RANK ENTER TERMINUS STREET, TURN LEFT AT VOORTREKKER STREET TURN LEFT KIRKLAND STREET, TURN RIGHT INTO ALLEN STREET PROCEED STRAIGHT TO ARBOR PARK SUBURB, TURN RIGHT INTO N11 ROAD PROCEED STRAIGHT TO BALLENGICH TURN LEFT INTO R621 ROAD TO SKOBARIN SETTLEMENT PROCEED STRAIGHT TURN RIGHT ENTER DANNHAUSER TOWN TURN LEFT TO DANNHAUSER APPROVED TAXI RANK, RETURN WITH SAME ROUTE TO NEWCASTLE. 12.16 12.17 2202BQ2207B500057663 - NEWCASTLE TO UTRECHT FROM NEWCASTLE TAXI RANK WITH VOORTREKKER STREET TURN LEFT TO 34 KIRKLAND STREET AND TURN LEFT TO 31 ALLEN STREET AND TURN LEFT TO JOIN N11 ROAD TURN RIGHT TO UTRECHT ROAD AND TURN LEFT TO UTRECHT INTO APPROVED TAXI RANK AND RETURN BACK USING THE SAME BOUTE 2202BQ2207J810057637 - NEWCASTLE TO PAULPIETERSBURG FROM NEWCASTLE TAXI RANK, PROCEED STRAIGHT ACROSS TERMINUS STREET INTO VOORTREKKER STREET PROCEED STRAIGHT, TURN LEFT AT KIRKLAND STREET, TURN RIGHT AT ALLEN STREET PROCEED STRAIGHT VIA ARBOR PARK SUBURB, TURN LEFT ENTER N11 ROAD PROCEED STRAIGHT, TURN RIGHT INTO P483 VIA OSIZWENI TO UTRECHT, TURN RIGHT AT UTRECHT ROAD INTERSECTION ENTER R34 ROAD PROCEED STRAIGHT, TURN LEFT AT BLOOD RIVER ENTER R33 ROAD AND R34 PROCEED STRAIGHT TO VRYHEID, TURN LEFT AT STILWATER BP GARAGE PROCEED STRAIGHT ENTER R33 ROAD TO PAULPIETERSBURG TURN RIGHT AT KRUGER STREET PROCEED STRAIGHT ENTER PAULPIETERSBURG TAVI DAWL FET VIEN MENT FON ENVERTION FOR TAXING TURN RIGHT AT KRUGER STREET PROCEED STRAIGHT ENTER PAULPIETERSBURG 12.18 TAXI RANK. RETURN SAME ROUTE TO NEWCASTLE. 2202B02207J810057638 - FROM NEWCASTLE TAXI RANK, PROCEED STRAIGHT ACROSS TERMINUS STREET INTO VOORTREKKER STREET PROCEED STRAIGHT, TURN LEFT AT KIRKLAND STREET, TURN RIGHT AT ALLEN STREET PROCEED STRAIGHT VIA ARBOR PARK SUBURB, TURN LEFT ENTER N11 ROAD PROCEED STRAIGHT, TURN RIGHT INTO P483 VIA OSIZWENI TO UTRECHT, TURN RIGHT AT UTRECHT ROAD INTERSECTION ENTER R34 ROAD PROCEED STRAIGHT, TURN LEFT AT BLOOD RIVER ENTER R33 ROAD AND R34 PROCEED STRAIGHT TO VRYHEID, TURN LEFT AT STILLWATER BF GARAGE PROCEED STRAIGHT, ENTER R33 ROAD TO PAULPIETERSBURG TURN RIGHT AT KRUGER STREET PROCEED STRAIGHT ENTER WINDERTROPUED STRAIGHT ENTER R33 ROAD TO PAULPIETERSBURG TURN RIGHT AT KRUGER STREET PROCEED STRAIGHT ENTER 12.19 PAULPIETERSBURG TAXI RANK. RETURN SAME ROUTE TO NEWCASTLE 12 20 2202BR2100F500057611 - MADADENI TO NEWCASTLE FROM KWAHOFINA ECANAN SECTION NEW SETTLEMENT HOUSING AND THE RIVERSIDE PROCEED STRAIGHT ON ROAD BETWEEN SECTION 3 AND RIVERSIDE HOUSING AT FOUR WAY STOP PROCEED STRAIGHT VIA METHODIST CHURCH VIA SECTION 1 CLINIC AND TAXI RANK, TURN RIGHT AT SECTION 1 RANK PROCEED STRAIGHT, TURN LEFT AT KWAMAVUSO CORNER HOUSE PROCEED STRAIGHT, TURN LEFT AT LUTHERAN CHURCH PROCEED STRAIGHT, TURN RIGHT EMBONGOLWENI CHURCH, VIA BP GARAGE, VIA AMAJUBA DISTRICT OFFICE IKHWEZI SECTION AND VIA SAPS STATION MADADENI AT ROBOT, TURN RIGHT TO INGAGANE INTERSECTION, TURN RIGHT AT THE ROBOT CROSSING INGAGANE RIVER VIA RAILWAY STATION MATUKUSA NEW TOWNSHIP AT KEYWAY MOTORS (MATUKUSA) ROBOT PROCEED STRAIGHT VIA RAILWAY STATION KARBOCHEM, TURN LEF ENTER ROAD N11 AND TURN RIGHT INTO ALLEN STREET TO NEWCASTLE, VIA ARBOR PARK TOWN HOUSES, PROCEED ON ALLEN STREET ENTER NEWCASTLE, TURN LEFT AT KIRKLAND STREET, TURN RIGHT AT VOORTREKKER STREET PROCEED STRAIGHT ACROSS TERMINUS STREET TAXI RANK. RETURN WITH THE SAME ROUTE TO MADADENI TOWNSHIP. OR TUBN RIGHT AT KEYWAY MOTORS ROBOT INTO ALBERT WESSELS ROAD VIA EMABHODINI NEWCASTLE TEXTILE INDUSTRIES AND HEAV ENGINEERING INDUSTING HOUTH HOUTH ALDERT WESSLES HOUTE WAL EWADIODNI NEW ASTLET LATHLE INDUSTING AT MID HEAVT ENGINEERING INDUSTRY. PROCEED STRAIGHT VIA ENGINE GARAGE. VIA FOUR WAY STOP PROCEED STRAIGHT, TURN RIGHT AT ROBOT VIA KARDBRO TESTING STATION, TURN RIGHT ENTER HARDWICK STREET, TURN LEFT AT KINGS HOTEL INTO HARDING STREET PROCEED STRAIGHT, TURN RIGHT AT BP GARAGE AND BRAD LOWS FURNISHERS, INTO ALLEN STREET PROCEED STRAIGHT, TURN LEFT AT KINGS HOTEL INTO HARDING STREET PROCEED STRAIGHT, RIGHT INTO VOORTREKKER STREET PROCEED STRAIGHT ACROSS TERMINUS STREET ENTER NEWCASTLE APPROVED TAXI RANK. RETURN WITH SAME ROUTE TO MADADENI TOWNSHIP. SAME HOULE TO MADADENI TOWNSHIP. 2202BR2100F500057612 - MADADENI (LIBRARY) TO NEWCASTLE FROM MADADENI LIBRARY AND COMMUNITY HALL, TURN LEFT INTO BEER WHOLESALE, TURN RIGHT AT ROBOT, AND PROCEED TO AMAJUBA COLLEGE, MAGISTRATE OFFICE. OR FROM MADADENI LIBRARY, TURN RIGHT TO ROAD INTERSECTION BETWEEN SECTION 2 AND 3, TURN LEFT TO KWASBALI TAVERN (BETWEEN 2 AND 3), TURN LEFT METHODIST CHURCH, PROCEED TO SECTION 1 CLINIC, KHUZANI SHOPPING CENTRE, PROCEED STRAIGHT TO BP GARAGE, AMAJUBA DISTRICT MUNICIPALITY OFFICE, IKHWEZI SECTION/POLICE STATION, TURN RIGHT AT ROBOT, TURN RIGHT TO INGAGANE ROAD INTERSECTION. TURN RIGHT AT THE ROBOT CROSSING INGAGANE RIVER TO MATUKUSA NEW TOWNSHIP AT KEYWAY MOTORS (MATUKUSA) ROBOT PROCEED STRAIGHT TO RAILWAY STATION KARBOCHEM. TURN LEFT ENTER NOAD N11 AND RIGHT INTO ALLEN STREET TO NEWCASTLE INTO ARBOR PARK TOWN HOUSES, PROCEED ON ALLEN STREET ENTER NEWCASTLE. TURN LEFT AT KIRKLAND STREET, TURN RIGHT AT VOORTREKKER STREET PROCEED ACROSS TERMINUS STREET ENTER APPROVED NEWCASTLE TAXI RANK. RETURN WITH THE SAME ROUTE TO MADADENI TOWNSHIP 12.21 MADADENI TOWNSHIP

		transport	G	AZETTE
		Department:		KZNG23-2019-SEP
		Transport		
	STRUCTURE SALVE	Province of KwaZulu-Natal	nc nc	GION: ALL
12.22	FROM MADADE BHEKUKUPHIW/ TO KWASBALI T MUNICIPALITY C ENTER ROAD 0/ ENTER RIGHT AT STREET, PROCE ALTERNATE: R( STARTING POIN	N RESTAURANT, LEFT AT EHASHINI STOU AVERN, TURN LEFT AT METHODIST CHU PFICE, INTO IKHWEZI SECTION, TO MAE 83 FROM UTRECHT, OSIZWENI TO NEW LLEN STREET AT KEYWAY MOTORS PR ALLEN STREET TO NEWCASTLE, PROCI 20 ACROSS TERMINUS STREET ENTER DUTE T SAME AS ABOVE BUT AT KEYWAY MO	NEWCASTLE SHENI AMHLOPHE TO ENYOKENI SECTION 3, TURN LI P TO ST JOHN CHURCH, TURN RIGHT TOWARDS SHO RCH, TO CLINIC NO.1 AT SECTION 1 TO SECTION1, TI IADENI POLICE STATION, TURN RIGHT AT ROBOT, RI CASTLE, TURN RIGHT AT KEYWAY MOTORS TO EMAE OCED STRAIGHT, INTO RAILWAY STATION, KARBOCI SED ON ALLEN STREET, TURN LEFT AT KIRKLAND STI APPROVED NEWCASTLE TAXI RANK. RETURN WITH TORS PROCEED STRAIGHT, TO RAILWAY STATION, T STLE, PROCEED STRAIGHT, INTO ARBOR PARK SUBU	PRITE CENTRE, RIGHT AT CLINIC NO.7, URN LEFT AT BP GARAGE, TO AMAJUBA GHT AT INGAGANE INTERSECTION ROBOT BHODI, PROTECTION SERVICE TURN HEM OFF-RAMP TURN LEFT ENTER N11, REET, TURN RIGHT AT VOORTREKKER SAME ROUTE TO MADADENI TOWNSHIP O KARBOCHEM OFF-RAMP, TURN LEFT
	STREET ENTER	NEWCASTLE APPROVED TAXI RANK. RE	TURN SAME ROUTE TO MADADENI TOWNSHIP.	
12.23	FROM ZENZELE FOR DEAF, TUR POLICE STATIO TOWNSHIP. AT AT ROBOT, PRO OFFICE, VIA KHI MADADENI POLICE STATIO PROCEED STRA TEXTILE INDUS PROCEED TURM KHUZANI SHOPI POLICE STATIO	N LEFT CLINIC NO.5, SECTION5, VIA NTC , TURR RIGHT TO INGAGANE INTERSEC (EWAY MOTORS (MATUKUSA) ROBOT TI CEED. TURN LEFT AT CLINIC 3 SECTION IZANI SHOPPING CENTER, LEFT AT BP ( CE STATION ROBOT, PROCEED STRAIG IGHT, TURN AT KEWAY MOTORS INTO A RIES OFFLOAD AND LOAD ALL AROUNE LEFT AT CLINIC 3 SECTION 3 VIA KWAS VING CENTER, LEFT AT BP GARAGE VIA N ROBOT, PROCEED TO NEWCASTLE OF	DADENI HOSPITÁL, TURN LEFT AT THOKOZA SHOPP BEKO L. P. SCHOOL, TURN LEFT OR RIGHT AMAJUBA TION, TURN RIGHT AT THE ROBOT CROSSING INGAC JRN RIGHT AT INTERSECTION BETWEEN 5 AND 2 TOU 3 VIA KWASIBALI TAVERN, TURN LEFT AT METHODIS SARAGE, VIA MAGISTRATE VIA AMAJUBA DISTRICT, V HT TURN RIGHT INTO P483 ROAD TO MATUKUSA NEV SIPHEPHE ROAD PROCEED STRAIGHT ENTER ALBEF ITEXTILE INDUSTRIES OR RETURN WITH SAME ROUT BALI TAVERN, LEFT AT METHODIST, VIA SECTION 1, VAGISTRATES OFFICE VIA AMAJUBA DISTRICT VIA IK RETURN WITH SAME ROUTE TO APPROVED CHECK	A COLLEGE, VIA MAGISTRATE OFFICE, VIA SANE RIVER, VIA MATUKUSA NEW WARDS BEER WHOLESALE, TURN LEFT ST, VIA SECTION I, VIA AMAJUBA DISTRICT I'A IKHWEZI SECTION, TURN RIGHT AT V SETTLEMENT (PICK AND DROP) TW WESSELS DRIVE TO NEWCASTLE TE TO MADADENI APPROVED TAXI RANK. VIA AMAJUBA DISTRICT OFFICE, VIA (HWEZI SECTION, RIGHT AT MADADENI
12.24	FROM BREWER' TURN RIGHT AC STRAIGHT, TUR ROAD INTERSEC VIA AMAJUBA TI OFFICE PROCEI RAILWAY STATI HOUSES, PROC	ROSS ROAD MOYOMUHLE TAXI RANK, T N LEFT ZENZELE SHOPPING CENTER AT TION SHORT HOMES. VIA CRIPPLE CEN ECHNOLOGY CENTRE, LEFT ENTER ROA DO STANIGHT TO INGAGANE RIVER, VIA DN, KARBOCHEM, TURN LEFT ENTER RO EED ON ALLEN STREET ENTER NEWCAS	O NEWCASTLE IN (KWAMSIMANGO), TURN LEFT AT BREWERY, VIA I' URN RIGHT AT KWADLAMINI CORNER HOUSE BETWE SECTION 5, PROCEED BETWEEN SECTION5 AND MA TRE VIA EDUCATION (OFFICE CIRCUIT OFFICE) ROAI D FROM OLD KZT DEPOT, BEER WHOLESALER, VIA A MATUKUSA NEW TOWNSHIP. AT KEWAY MOTORS (M, JAD N11 AND RETURN RIGHT INTO ALLEN STREET TO TILE, TURN LEFT AT KIRKLAND STREET, TURN RIGHT XI RANK. RETURN WITH SAME ROUTE TO MADADENI	EEN HOSPITAL AND SECTION 6, PROCEED JDADENI HOSPITAL. TURN RIGHT AT D BETWEEN SECTION 5 OPENING VELD, IMAJUBA COLLEGE, VIA MAGISTRATE ATUKUSA) ROBOT PROCEED STRAIGHT VI D NEWCASTLE, VIA ARBOR PARK TOWN AT VOORTREKKER STREET, PROCEED
12.25	FROM N SECTIC CLINIC OR RIGH MUZIKAYISE JUI BREWERY VIA V CENTRE. AT RO INGAGANE ROB ROAD. VIA LIGH LEFT AT KIRKLA	T. TURN RIGHT ENTER M SECTION. TUR NIOR PRIMARY, TURN RIGHT ENTER L SI INGINIA SUPERMARKET, VIA MADADENI BOT TURN RIGHT ENTER MAIN ROAD PA OT CROSS-OVER INGAGANE RIVER TUR T AND TEXTILE INDUSTRIES EMABHODIN	I ENTER P SECTION ENTER ROAD FROM P1 STOP, VI N RIGHT AT ROAD INTERSECTION VIA DEDANGIFUNE SCTION STRAIGHT TURN LEFT ON ROAD BETWEEN S LIGHT INDUSTRIES, VIA BINDA HARDWARE MOYOMU 83 FROM NEWCASTLE TO OSIZWENI, BUFFALO FLAT: N LEFT AT KEYWAY MOTORS ROBOT INTO ASIPHEPH II TO NEWCASTLE VIA PROTECTION SERVICE TURN I KER STREET PROCEED ACROSS TERMINUS STREET	DE HIGH SCHOOL, TURN LEFT ECTION 7 AND SECTION 6 TO MADADENI JHLE TAXI RANK AND COMMUNITY S AND UTRECHT TO NEWCASTLE AT HE ROAD ENTER ALBERT WESSELS RIGHT ALLEN STREET PROCEED TURN
12.26	FROM R-SECTIC VIA ZENZELE SI AMAJUBA TECH SERVICE, TURN ASIPHEPHE RO/ ALTERNATIVE R FROM EGESINI SCHOOL, TURN SUPERMARKET AMAJUBA TECH STRAIGHT, VIA I PROTECTION SI	IOPPING COMPLEX, VIA MADADENI HOS NOLOGY CENTRE, TURN LEFT ENTER SI LEFT AT INGAGANE INTERSECTION ROI DD, PROCEED STRAIGHT ENTER ALBER OUTE SECTION 7 R VIA KHULAKAHLE CRÈCHE LEFT AT L POST OFFICE BOX, TURN LEF VIA MADADENI HOSPITAL, TURN RIGHT NOLOGY, TURN LEFT, ENTER SECTION 2 KHWEZI STATION, TURN RIGHT AT ASIP ERVICES, TURN RIGHT, ENTER ALLEN ST STREET, PROCEED ACROSS TERMINAL	R ROAD BETWEEN R-SECTION AND SECTION 6, TURI PITAL, TURN RIGHT AT INTERSECTION, VIA CRIPPLE ECTION 2, VIA AMAJUBA COLLEGE, VIA MAGISTRATES SOT ROAD 483, VIA MATUKUSA NEW SETTLEMENT, A WESSELS ROAD, VIA EMABHODINI TEXTILE AND LIG VIA MCEBOWOLWAZI PRIMARY SCHOOL, TURN RIGH T AT HOUSE L597, TURN RIGHT AT MAZULU HIGH SC AT ROAD INTERSECTION, VIA CRIPPLE CENTRE, VIA ROAD, VIA AMAJUBA COLLEGE, VIA MAGISTRATES ( HEPHE ROAD, ENTER ALBERT WESSELS ROAD, VIA A REET, PROCEED STRAIGHT, TURN LEFT AT KIRKLAN STREET, ENTER NEWCASTLE APPROVED TAXI RANK	CENTRE AND VIA CIRCUIT OFFICE, VIA S OFFICES AND MADADENI POLICE T AMATUKUSA ROBOT, TURN RIGHT INTO SHT INDUSTRIES. HT AT MCEBOWOLWAZI PRIMARY HOOL, TURN LEFT AT ZENZELE EDUCATION CIRCUIT OFFICE, VIA DFFICE AND SAPS STATION, PROCEED MABHODINI PROCEED STRAIGHT, VIA ID STREET, TURN RIGHT AT
12.27	LISTER FARM/SI THEKU RIVER/B AT MKHULUKHU TURN LEFT AT L ENTERPRISE, TI MATERIAL SUPF NEWCASTLE TO ALBERT WESSE RIGHT INTO ALL	JTHELEZI SHOP 1087, VIA HLONIPHANI H LU STORE, TURN RIGHT AT KUSAKUSA/ OKOTHWAYO BRICK BLOCKS, TURN RIC JRN RIGHT AT MADADENI BREWERY VIA LY STORE, STRAIGHT MOYOMUHLE TAJ OSIZWENI UTRECHT- STRAIGHT ACRO SJ DRIVE OR STRAIGHT, VIA RAILWAY S	AMOKUHLE PRIMARY, VIA FAMILY PACK STORE, TUP REST ON THE RIGHT, ENTER P 1 SECTION (MTN ARIAI SOMETHING XM SECTION, VIA EYAKHO COMPLEX GC HT AT EKHAMDUZE LIQUOR STORE L SECTION, VIA I VIRGINIA SUPERMARKET, VIA MADADENI LIGHT TEX (I RANK VIA COMMUNITY CENTRE. AT ROBOT TURN F SS INGAGANE RIVER ROBOT TO THE NEXT ROBOT VI TATION KARBOCHEM OFF-RAMP, TURN LEFT AT KIRKLA I INTO TOWN (ALLEN STREET) TURN LEFT AT KIRKLA	L) BUHLEBOMSHADO SHOP, TURN LEFT ) STRAIGHT VIA EKUPHAKAMENI STORE, MADODA BUTCHERY AND CAFÉ (TILE INDUSTRIES, VIA BINDA BUILDING RIGHT ENTER MAIN ROAD FROM A KEYWAY MOTORS, RETURN RIGHT TO N11 ABOUT 1 KILOMETER DRIVE TURN

1		transport	GAZETTE
2 Mar		Department:	
		Transport	
	State -	Province of KwaZulu-Natal	
12.28		0057624 - MADADENI TO NEWCASTLE	
	RIGHT ENGULU LEFT AT LOKOT INTERSECTION, AT EYETHU MO' CENTRE ENTER CRIPPLE CENTE MAGISTRATES ( MATUKUSA NEV EMABHODINI PF VIA KADBRO VE PROCEED STRA TURN LEFT AT F	BENI OR KUSAKUSA ENTER M-SECTION HWAYO BRICK & TILE SUPPLY, TURN F ENTER ROAD BETWEEN SECTION 7 (L ROAD BETWEEN SECTION 7 MADADEI RE, VIA CIRCUIT OFFICE, VIA AMAJUBA OFFICE, VIA MADADENI POLICE STATIC V SETTLEMENT, TURN RIGHT KEYWAY ROCEED STRAIGHT VIA ENGINE GARAC HICLE TESTING ENTER HARDWICK ST	MAKHULUKHULU SUPERMARKET, TURN LEFT AT THE CORNER PROCEED STRAIGHT, TURN Y, VIA EYAKHO SHOPPING COMPLEX PROCEED STRAIGHT VIA EKHAMDUZE STORE, TURN NIGHT AT EKHAMDUZELIQUOR STORE ENTER L SECTION PROCEED, STRAIGHT TURN RIGHT, AT 0 AND SECTION 6, TURN LEFT PROCEED STRAIGHT, VIA AMAZULU HIGH SCHOOL, TURN LEFT N ROAD BETWEEN MADADENI HOSPITAL AND SECTION 6, TURN LEFT AT ZENZELE SHOPPING NI HOSPITAL, PROCEED STRAIGHT TURN RIGHT ENTER ROAD SECTION 5 AND OPEN VELD, VIA TECHNOLOGY CENTRE PROCEED STRAIGHT TURN RIGHT ON P483 ROAD, TO NEWCASTLE, VIA NO PROCEED STRAIGHT ACROSS ROBOT, TURN RIGHT ON P483 ROAD, TO NEWCASTLE, VIA ROBOT ENTER ASIPHEPHE ROAD PROCEED STRAIGHT ENTER ALBERT WESSELS DRIVE, VIA BC, PROCEED STRAIGHT ACROSS 4 WAY STOP TURN RIGHT AT ROBOT INTO FARADAY STREET, REET, TURN OR PROCEED STRAIGHT, VIA VLAM CRESCENT TURN RIGHT AT HARDWICK STREET R HARDING STREET PROCEED STRAIGHT, TURN LEFT. ALLEN STREET PROCEED STRAIGHT, NORTREKKER STREET PROCEED STRAIGHT TERMINUS ENTER APPROVED NEWCASTLE TAXI
12.29	FROM KWABES: AND 5), VIA WAL MAGISTRATES ( RAILWAY STATI STATION/NEWC STREET ENTER (ISCOR PTY LTC TURN RIGHT AT RIGHT PROCEEI TURN RIGHT TO TURN LEFT ENT ENTER NEWCAS APPROVED NEV	LI TO WALL SHOP, VIA SURGERY, VIA E DFFICE, VIA POLICE STATION, TURN RI DN, VIA KARBOCHEM, TURN LEFT OR E ASTLE HIGH SCHOOL, TURN LEFT AT K APPROVED NEWCASTLE TAXI RANK. F N, TURN OFF. TURN LEFT AT EMATSHE T-JUNCTION, TURN LEFT AT ROBOT B D ON ROAD, VIA SECTION 5, AMAJUBA INGAGANE INTERSECTION. AT KEWW ER ROAD 11 AND TURN RIGHT INTO AI STLE, TURN LEFT AT KIRKLAND STREE VCASTLE TAXI RANK. RETURN WITH S/	L, VIA EGESINI, RIGHT AT ROAD INTERSECTION, RIGHT AT ZENZELE T-JUNCTION (BETWEEN 4 EZINCWADINI, VIA MAZIBUYE TESTING STATION, LEFT OF RIGHT VIA AMAJUBA COLLEGE, VIA GHT AT INGAGANE INTERSECTION AND ROBOT. AT KEYWAY MOORS PROCEED STRAIGHT VIA INTER N11 ROAD, TURN RIGHT AT ALLEN STREET, VIA ARBOR PARK, POLICE KIRKLAND STREET, TURN RIGHT AT ALLEN STREET, VIA ARBOR PARK, POLICE RETURN WITH SAME ROUTE TO MADADENI TOWNSHIP OR FROM BESTER STOP T-DISJUNCTION INI AMHLOPHE PROCEED STRAIGHT VIA OLD KZT DEPOT, VIA WORLD OF PRAISE CHURCH, EER WHOLESALE, ENTER ROAD BETWEEN SECTION 2 EAST AND SECTION 5 WEST, TURN COLLEGE, MAGISTRATES OFFICE AND POLICE STATION PROCEED TO INGAGANE T-JUNCTION, AY MOTORS (MATUKUSA) ROBOT PROCEED STRAIGHT VIA ARBOR PARK TOWN HOUSES, PROCEED ON ALLEN STREET TO NEWCASTLE. VIA ARBOR PARK TOWN HOUSES, PROCEED ON ALLEN STREET T, TURN RIGHT AT VOORTREKKER STREET PROCEED ACROSS TERMINUS STREET ENTER ME ROUTE TO MADADENI TOWNSHIP.
12.30	FROM KWAHOF RIVERSIDE HOU SECTION 1 RAN PROCEED STRA STATION MADA NEW TOWNSHIF AND TURN RIGH LEFT AT KIRKLA SAME ROUTE TT TEXTILE INDUS RIGHT AT ROBC PROCEED STRA STREET, TURN F	ISING AT FOUR WAY STOP PROCEED S K PROCEED STRAIGHT TURN LEFT AT UIGHT TURN RIGHT AT EMBONGOLWEN DENI AT ROBOT TURN RIGHT TO INGAC AT KEYWAY MOTORS (MASTUKUSA) I IT INTO ALLEN STREET TO NEWCASTL ND STREET, TURN RIGHT AT VOORTRE O MADADENI TOWNSHIP. TURN RIGHT J FRIES AND HEAVY ENGINEERING INDU JT VIA KARDBRO TESTING STATION, TU JGHT, TURN RIGHT AT BP GARAGE ANU JGHT, TURN RIGHT AT BP GARAGE ANU	IT HOUSING AND THE RIVERSIDE PROCEED STRAIGHT ON ROAD BETWEEN SECTION 3 AND STRAIGHT VIA METHODIST CHURCH VIA SECTION 1 CLINIC AND TAXI RANK, TURN RIGHT AT KWAMAVUSO CORNER HOUSE PROCEED STRAIGHT TURN LEFT AT LUTHERAN CHURCH II CHURCH, VIA BP GARAGE VIA AMAJUBA DISTRICT OFFICE IKHWEZI SECTION AND VIA SAPS JANE INTERSECTION, TURN RIGHT AT THE ROBOT CROSSING INGAGANE RIVER VIA MATUKUSA ROBOT PROCEED STRAIGHT VIA RAILWAY STATION KARBOCHEM, TURN LEFT ENTER ROAD N11 E, VIA ARBOR PARK TOWN HOUSES, PROCEED ON ALLEN STREET TAXI RANK RETURN WITH AT KEYWAY MOTORS ROBOT INTO ALBERT WESSWLS ROAD VIA EMABHODINI(NEWCASLE STRY), PROCEED STRAIGHT ENGE GARAGE VIA FOW WAY STOP PROCEED STRAIGHT, TURN RIN RIGHT ENTER HARDWICK STREET, TURN LEFT AT KINGS HOTEL INTO HARDING STREET D BRADROWS FURTHERS, INTO ALLEN STREET PROCED INTO HARDING STREET D BRADROWS FURTHERS, INTO ALLEN STREET PROCEED STRAIGHT, TURN COCED STRAIGHT ENGER GARAGE VIA FOUR WAY STOP PROCEED STRAIGHT, STREET D BRADROWS FURTHERS, INTO ALLEN STREET PROCED INTO HARDING STREET D BRADROWS FURTHERS, INTO ALLEN STREET PROCED STRAIGHT, TURN LEFT AT KINGS HOTEL INTO HARDING STREET D BRADROWS FURTHERS, INTO ALLEN STREET PROCED STRAIGHT, TURN LEFT AT KINGS HOTEL INTO HARDING STREET D BRADROWS FURTHERS, INTO ALLEN STREET PROCED STRAIGHT, TURN LEFT AT KINGS HOTEL APPROVED TAXI RANK
12.31	2202BR2202BR0	0057620 - MADADENI (JOBSTOWN / EN	IASONDEZA) TO MADADENI
	PRIMARY SCHO VIA ISCOR HOS PROCEED STRA MASONDEZA. AI CLINIC, TURN RI SECTION 1 TAXI	OL, PROCEED ACROSS THEKU RIVIA N IFEL (INGQAYI HOSTEL) PROCEED STRJ JGHT TURN LEFT SHOPRITE CHECKEF LTERNAIVE ROUTE FROM KWAMDLALC (GHT AT ROAD INTERSECTION PROCEI RANK VIA EKHUZANI, VIA EMBONGOL' CCEED STRAIGHT ENTER MAGISTRATE	N ROAD D1335, VIA ZUKA TRUST FARM, TURN LEFT JOBSTOWN SCHOOL AND ISIKHALISEZWE S. HASKRAAL PROCEED STRAIGHT, ENTER SECTION MADADENI, TURN RIGHT AT ISCOR HOSTEL, AIGHT TURN LEFT AT EMATSHENI AMHLOPHE, TURN RIGHT AT CORNER HOUSE KWAMDLALOSE IS ENTER CHECKERS APPROVED TAXI RANK OFF-LOAD AND RETURN WITH SAME ROUTE TO DSE CORNER HOUSE PROCEED STRAIGHT VIA CHECKERS SHOPPING CENTER, VIA SECTION 3 ED STRAIGHT VIA KWASIBALI TURN LEFT AT METHODIST CHURCH PROCEED STRAIGHT VIA WENI, VIA BP GARAGE, VIA IKHWEZI SECTION, VIA MADADENI POLICE STATION AT THE ROBOT AND WELFARE OFFICE PARKING AND LOAD / OFFLOAD. RETURN THE SAME ROUTE TO
12.32	2202BR2202BR0	0057621 - MADADENI TO MADADENI (S	IBHASHA KILBARCHAN)
		TLE TAXI RANK, TURN LEFT INTO TERI IT AT ALLEN STREET.	MINUS STREET, TURN RIGHT AT VOORTREKKER STREET, TURN LEFT AT KIRKLAND STREET,
	ALTERNATIVE.		
	HOSPITAL NEW VILLAGE RETUR INGAGANE ROA PROCEED STRA	CASTLE PRISON TURN RIGHT INTO ALI IN SAME ROUTE ACROSS N11, LEFT IN D, TURN LEFT TO KILBARCHEN GOLF (	IINUS STREET, TURN LEFT AT SUTHERLAND STREET, TURN LEFT AT HOSPITAL VIA PROVINCIAL LEN STREET, PROCEED TURN RIGHT INTON11 LADYSMITH ROAD, TURN RIGHT TO INDIAN TO KILBARCHEN VILLAGE, TURN LEFT AT 4TH AVENUE RETURN SAME ROUTE TURN LEFT INTO CLUB RETURN SAME ROUTE TURN LEFT, AT BUTHELEZI STREET VIA OLD POWERSTATION. N LEFT INTO INGAGANE CLUB INTO 3RD AVENUE AT INGAGANE TOWNSHIP OFFICE RETURN
	ALTERNATIVE.		
	STREET, PROCE HOSPITAL STRE ROAD TO MADA PROCEED STRA	EED STRAIGHT TURN LEFT AT SUTHER ET PROCEED STRAIGHT TURN RIGHT DENI, OSIZWENI AND UTRECHT, TURN IGHT ENTER VEZIBUHLE SETTLEMENT	NOSS TERMINUS STREET, TURN LEFT AT VOORTREKKER STREET, TURN RIGHT AT KIRKLAND LAND STREET VIA PICK N PAY SHOPPING CENTER VIA TECHNIKON SA. TURN LEFT AT ALLEN STREET VIA ARBOR PARK SUBURB, TURN LEFT ENTER N11 TURN RIGHT INTO P483 RIGHT KARBOCHEM VIA KARBOCHEM PROCEED STRAIGHT VIA ROY POINT CEMETERY, (KNOWN AS EMPONGPONGWENI) RETURN WITH THE SAME ROUTE TO NEWCASTLE JRN RIGHT TO BALLANGEIGCH AND RETURN AND TURN LEFT TO VEZIBUHLE.
12.33	FROM MADADE	0057631 - MADADENI TO ALL SECTION: NI SHOPRITE SHOPPING CENTRE TO A PRITE SHOPPING CENTRE.	S LL SECTIONS WITHIN MADADENI TOWNSHIP. PICK AND DROP TO AND FROM AND TURN TO





12.34 2202BR202BS00057622 - MADADENI TO OSIZWENI
 FROM MADDENI TO OSIZWENI TOWNSHIP FROM MAGISTRATE OFFICE, MADADENI TOWNSHIP, TURN LEFT ENTER ROAD BETWEEN SECTION 2 AND MUNICIPALITY OFFICES. TURN RIGHT AT BP GARAGE PROCEED STRAIGHT VIA IMBONGOLWENI CHURCH, VIA KHUZANI SHOPPING CENTRE VIA METHODIST CHURCH. SECTIONS 1 PROCEED STRAIGHT AT FOUR WAY STOP ON ROAD BETWEEN RIVERSIDE HOUSES AND SECTION 3 TURN RIGHT AT FOUR WAY STOP ON ROAD BETWEEN RIVERSIDE HOUSES AND SECTION 3 TURN RIGHT AT FOUR WAY STOP ON ROAD BETWEEN RIVERSIDE HOUSES AND SECTION 3 TURN RIGHT AT KWAMABOYA. VIA EHASHINI STOP. VIA ST HOHN CHURCH, TURN RIGHT AT CHECKERS SHOPPING CENTRE VIA (LINIC SECTION 3, TURN LEFT AT CLINIC, AND PROCEED VIA MADADENI LIBBARY, VIA BEER WHOLESALE DEPORT, VIA MAZIBUYE TESTING STATION. PROCEED STRAIGHT, AT ZENZELE SHOPPING CENTRE, TURN RIGHT AT ROAD INTERSECTION (ROAD BETWEEN SECTION 6 AND SECTION7), VIA MADADENI HOSPITAL, TURN LEFT AT A MAZULU HIGH SCHOOL, TURN RIGHT AT ROAD INTERSECTION (ROAD BETWEEN SECTION 6 AND SECTION7), VIA MADADENI HOSPITAL, TURN LEFT AT THE ROBOT ENTER ROAD TO SIZWENI AND UTRECHT VIA NINE MILE STOP, VIA BLAAUBOSCH AREA, TURN RIGHT AT EMPANGENI, TURN LEFT AT THE ROBOT ENTER ROAD TO SIZWENI AND UTRECHT VIA NINE MILE STOP, VIA BLAAUBOSCH AREA, TURN RIGHT AT EMPANGENI, TURN LEFT AT THE ROBOT ENTER ROAD TO SIZWENI AND UTRECHT VIA NINE MILE STOP, VIA BLAAUBOSCH AREA, TURN RIGHT AT CHAPANGENI, TURN LEFT AT THE ROBOT ENTER ROAD TO SIZWENI AND UTRECHT VIA NINE MILE STOP, VIA BLAAUBOSCH AREA, TURN RIGHT AT CHAPANGENI, TURN LEFT AT THE ROBOT ENTER NOAD DISCUTARIN, AND TAXIN AND ALONS ON AND VIA BUSINESS ARE, VIA POST OFFICE (OSIZWENI) AND S.A.P.S. STATION, TURN LEFT PROCEED STRAIGHT, TO TOP TANK, TURN LEFT AT WAMBHOKO (SAND SUPLY DEPORT) VIA LONG HOMES HOUSING, TURN RIGHT AT MATSHEKETSHENI SECTION, VIA KWA MAKHANYA SHOPPING CENTRE, TURN RIGHT AT MATSHEKETSHENI SECTION, VIA KWA BOS SHOPPING CENTRE, AND MASKOPHASINI, TURN LEFT AT TER PROCEED STRAIGHT VIA KWAARHANYA SHOPPING CENTRE, T

		transport	_		GAZETTE	
Q		Department:			LGKZNG23-2019-SEP	
4	ALL	Transport Province of KwaZulu-Na	atal		REGION: ALL	
1)	Application Nun	nber: APP0114745	2)		Gazette Number: LGKZNG23-2019-SEP	
3)	Applicant: MM L ID NO. 77050554	UTHULI	4)	l	Applicant Address: PO BOX 2398 ESIKHAWINI 3887	
5)	Existing Licence ID NO. 63071358	<b>Holder:</b> SN KHANYILE 550082	6)	F	Existing Licence Holder Address: PO. BOX 8515 ESIKHAWINI 3887	
7)	Type of applicat	ion: NORMAL TRANSFER	8)	(	Operating Licence Number: LGKZN0703001128	
9)	Vehicle Type: M		10)		1 X 15 (SEATED) + 0 (STANDING)	
11)	Region: UTHUN	GULU				
12.1		00050655 - ESIKHAWINI (MPEMBEN				
	MPEMBENI (LEX PARKWAY), TUR	ON TEA ROOM), TURN BACK ALON	NG D887, STRAIGHT DOWN THE	B10	AIGHT ACROSS MDLEBE MPUMA ROBOTS ALONG D887 TO (P106), PAST MADLANKALA, TURN RIGHT INTO R34 (JOHN ROS ON BOULEVARD, THEN LEFT INTO TAXI CITY RANK	
12.2	2207YW2207W30	00050647 - ESIKHAWINI TO RICHAF	RDSBAY			
	DOWN THE B10	(P106), PAST MADLANKALA, TURN	<b>RIGHT INTO R34 (JOHN ROSS</b>	PARK	IDLEBE MPUMA (EAST), INTO MELONI (P106). CARRY STRAIGHT KWAY), TURN LEFT WEST CENTRAL ARTERIAL CARRY STRAIGH RETURN ALONG THE SAME ROUTE.	
12.3	2207YW2207XJ0	0050654 - ESIKHAWINI TO EMPANO	GENI LOT 63			
	PARKWAY), STR	AIGHT INTO MAIN ROAD, OFF LOA	DING AT SPEEDY, TURN LEFT	NTO I	567, TURN RIGHT INTO N2, LEFT INTO R34 (JOHN ROSS PRESIDENT SWART AVENUE, OFF LOADING AT CENTRAL PARK RANK EMPANGENI AND RETURN ALONG THE SAME ROUTE.	
12.4		00050648 - ESIKHAWINI TO RICHAF				
	THE B10 (P106), THE ROAD, OFF RETURN. STRAI	2. DEPART ESIKHAWINI RANK, LEFT INTO MTHOMBONI ROAD, RIGHT INTO MDLEBE MPUMA (EAST), INTO MELONI (P106), CARRY ON STRAIGHT DOWN THE B10 (P106), PAST MADLANKALA, TURN RIGHT INTO R34 (JOHN ROSS PARKWAY), TURN RIGHT INTO ALUMINA ALLEE, 100 METRES AWAY FROM THE ROAD, OFF LOADING AT BUS STOP (MARINGINI), RETURN. STRAIGHT ACROSS ALUMINA ALLEE, OFF LOADING AT AMALGAMATED, ENGINE GARAGE, IKHWEZI DEPORT BELL, SHELL GARAGE, ZCBF, DOLLAR DRIVE, TURN RIGHT AND LEFT INTO BULLION BOULEVARD AND TURN LEFT INTO TAXI RANK RICHARDSBAY, AND RETURN ALONG THE SAME				
12.5		0050650 - ESIKHAWINI TO EMPANO	GENI RAIL			
	R34 (JOHN ROS RANK, OFF LOAI STREET, THEN L TO EMPANGNI C	S PARKWAY), STRAIGHT INTO TAN DING THEN TURN INTO MAIN ROAI LEFT INTO LOT 63 TAXI RANK, TUR	INER ROAD, OFF LOADING AT H D, TURN LEFT AND RIGHT GRA IN RIGHT INTO N2 (NGOYA X RO , THEN RIGHT INTO B-RANK, TU	ENTU NTHAI DADS) RN R	RIGHT INTO TANNER ROAD, TURN LEFT INTO R34, RIGHT INTO	
12.6	2207YW2207XJ0	0050657 - ESIKHAWINI (PORT DUN	FORD) TO EMPANGENI			
	STRAIGHT TO M MADLANKAL, TU MOTORS, LEFT	ASONGO X ROADS, TURN LEFT IN IRN LEFT INTO R34 (JOHN ROSS P.	TO MDLEBE MPUMA, RIGHT IN ARKWAY), TURN LEFT INTO TA DAD, LEFT AND RIGHT INTO GR	TO ME	M AND TURN BACK ALONG D537, TURN LEFT INTO D1597, IELONI (P106), CARRY STRAIGHT DOWNTHE B10 (P106), PAST R ROAD, OFFLOADING AT KENTUCKY, POST OFFICE, EMRIC AM HIGHWAY, TURN RIGHT INTO MAXWELL STREET, THEN LEFT	
12.7	TAXI RANK OR 2.ENTRY OR RAI WRITTEN PERM SUPPLIED TO T		DE BUS STOPS. NOT PERMITTED WITHOUT PY OF WHICH MUST BE	'N ON	NLY AT DESIGNATED	
	ON A COMMON 22 OF 2000, TH SUCH ROUTE I SUPPLIED TO T 4.AT RANKS, WH THAT CAN BE A	ING ENTERED INTO AN AGREEME I ROUTE, AS CONTEMPLATED BY S E PICKING UP OR SETTING DOWN S NOT PERMITTED. A COPY OF SU THE BOARD. IETHER ON – STREET OR OFF – S' ACCOMODATED IN THE DEMARCA' V VEHICLES MUST HOLD ELSEWHE	SECTION 88(2)(B) OF ACT OF PASSENGERS ON ICH AGREEMENT MUST BE TREET, ONLY THE TAXIS TED AREA MAY OCCUPY THE			
	HOLDING AREA 5.RANK PERMIT RESPECT OF A TOWNS AND C DESTINATIONS	AS. S OR LETTERS OF AUTHORITY MU LL RANKS IN MUNICIPAL AREAS, II ITIES AND IN PARTICULAR INTER-F	IST BE PRODUCED IN N PARTICULAR MAJOR PROVINCIAL			
	TO THE CONDI GOOD FAITH A TRANSPIRE TH CAUSED CONF INCORRECT OF	TION THAT IT HAS BEEN APPROVE ND THAT SUCH ROUTE WILL BE IN AT THE ROUTE OR PORTION THEF LICT DUE TO IT HAVING BEEN APF R FALSE INFORMATION SUPPLIED	ED AND ALLOCATED IN IVALID SHOULD IT REOF WILL, OR HAS PROVED BASED ON TO THE BOARD OR AS A			
	RESULT OF AN MUST BE RETU 7.THE VEHICLE	ERROR. IN SUCH INSTANCE THE IRNED TO THE BOARD FOR CORRI MUST BE COVERED BY MOTOR VE LIABILITY INSURANCE	OPERATING LICENCE ECTION.			

		<b>transport</b> Department: Transport Province of KwaZulu-Natal		GAZETTE LGKZNG23-2019-SEP REGION: ALL
1)	Application Nur	nber: APP0114789	2)	Gazette Number: LGKZNG23-2019-SEP
3)	ID NO. 2018/597	HLASENYUKA INVESTMENTS 062/07 /ILAZI NORTH TAXI OWNERS ASSOCIATION	4)	Applicant Address: 20 PIGEON DRIVE YELLOWWOOD PARK DURBAN KW-ZULU NATAL 4004
5)	Existing Licenc ID NO. 68120853	e Holder: LA MAPHUMULO 319087	6)	Existing Licence Holder Address: 20 PIGEON DRIVE YELLOWOOD DURBAN
				4000
7)		tion: NORMAL TRANSFER	8)	Operating Licence Number: LGKZN1203000030
9)	Vehicle Type: M		10)	1 X 15 (SEATED) + 0 (STANDING)
11) 12.1	Region: NINGIZ			
12.1	FROM APPROVI MDAKANE ROAI LEFT TO APPRO	D BECOMING ROAD R1902, PICK AND 'DROP, TURN LEFT INT	O PRINO	EROAD, TURN LEFT INTO KING DINGANE LEFT INTO SIBUSISO SE MCWAYIZENI AND TURN LEFT INTO ISIPINGO OLD MAIN ROAD FURN RIGHT INTO NWABI ROAD BACK TO ISIPINGO OLD MAIN ROAD
12.2	SUCH PURPOSE ASSOCIATION S IS NOT PERMIT HAVING ENTER THE PICKING UI THE BOARD.5. A OCCUPY THE R ROUTE 5 ALONG	E32. NO PICK UP OF PASSENGERS WILL BE EFFECTED IN AF AVE PASSENGERS WHO ARE BEING CONVEYED DIRECTLY TED WITHOUT THE WRITTEN PERMISSION OF THE LANDLOR ED INTO AN AGREEMENT WITH OTHER OPERATORS ON A C P OR SETTING DOWN OF PASSENGERS ON SUCH ROUTE IS T RANKS, WHETHER ON STREET OR OFF STREET, ONLY TH ANK. EXCESS VEHICLES MUST HOLD ELSEWHERE.6. NO PIC 3 THE WESTERN FREEWAY (N3) AND THE M13 EITHER WAY.	REAS WI TO THE D, A CC OMMON NOT PE IE TAXIS KING U	DROPPED OFF IN AREAS DESIGNATED BY THE MUNICIPALITY FOR HICH DO NOT FALL UNDER THE JURISDICTION OF THE STARTING POINT3. ENTRY OR RANKING ON PRIVATE PROPERTY PY OF WHICH MUST BE SUPPLIED TO THE BOARD.4. WITHOUT ROUTE AS CONTEMPLATED SECTION 88(2)(8) OF ACT 22 OF 2000, RMITTED. A COPY OF SUCH AGREEMENT MUST BE SUPPLIED TO THAT CAN BE ACCOMMODATED IN THE DEMARCATED AREA MAY P OR SETTING DOWN DOWN OF PASSENGERS PERMITTED ON
12.3	FROM APPROVI KING DINGANE, MSHIYENI MEM WARWICK AVEN	LEFT INTO SIBUSISO MDAKANE ROAD R1902 PICK N' DROP DRIAL HOSPITAL, BACK TO MANGOSUTHU HIGHWAY, LEFT I ULE, TURN RIGHT TO WEST STREET DROP PASSENGERS AL EPSTONE STREET, LEFT INTO PINE STREET, RIGHT INTO FIE	LEFT IN NTO R10 .ONG W	OAD LEFT INTO KING DINGANE BORABORA TURN AROUND TO ITO MANGOSUTHU HIGH WAY PICK 'N DROP LEFT INTO PRINCE 02, RIGHT INTO M4, LEFT INTO MOORE ROAD RIGHT INTO EST STREET RIGHT INTO POINT ROAD RIGHT INTO FISHER STREET, EET, LEFT INTO QUEEN STREET TAXI RANK AND PROCEED TO
				T, LEFT INTO MARKET ROAD, INTO THE SERVICE ROAD BEHIND THI
	RETURN	ET, AND PROCEED TO THE TAXI RANK.	OTTLE	
				OLD STREET, LEFT INTO MARKET ROAD, INTO WILLIAMS ROAD, CEED TO UMLAZI ALONG THE FORWARD ROUTE IN REVERSE.
	LUTHULI FREEV	K AVENUE TAXI RANK, LEFT INTO WEST STREET, RIGHT INT VAY (M4), AND PROCEED TO UMLAZI ALONG THE FORWARD DURNEY AND NO DROPPING OFF ON THE OUTWARD JOURNI	ROUTE	AMS ROAD, LEFT INTO MOORE ROAD, INTO INKOSI ALBERT IN REVERSE NB:NO PICKING UP OF PASSENGERS IN THE CBD ON
12.4	FROM APPROVI INTO SIBUSISO SARNIA ROAD F STOP IN DALTO RETURN. FROM DALTON RIGHT INTO SO	MDAKANE ROAD BECOMING ROAD R1902, PICK 'N DROP, JC 'ASS ROSSBURGH, RIGHT TURN UMBILO ROAD RIGHT TURN N ROAD. ROAD, TURN RIGHT INTO WILLIAMS ROAD, INTO SYDNEY RO	DAD, INT	LEFT INTO KING DINGANE, BORABORA TURN TO KING DINGANE OUTH COAST ROAD, EDWIN SWALES VC DRIVE, M7 RIGHT INTO STREET TURN RIGHT INTO DALTON ROAD TO APPROVED TAXI TO SARNIA, UMBILO ROAD, INTO EDWIN SWALES VC DRIVE (M7), O ROAD 1902 INTO SIBUSISO MDAKANE AND PROCEED AS PER SIDE.
12.5	FROM APPROVI BACK INTO KING TURN LEFT INTO	G DINGANE LEFT INTO SIBUSISO MDAKANE ROAD BECOMIN	G ROAD G ROAD	TURN LEFT KING DINGANE, BORABORA ROAD TURN AROUND R1902 PICK 'N DROP, TURN LEFT INTO PRINCE MCWAHYENZI AND RIGHT INTO R102 TURN LEFT INTO PROSPECTION INDUSTRIAL
12.6	FROM APPROVI DINGANE LEFT MSHIYENI MEM TURN LEFT INT	SIBUSISO MDAKANE ROAD BECOMING ROAD R1902 PICK 'N ORIAL HOSPITAL TURN LEFT TO R102 UMBILO ROAD, BEREA O M13 AND TURN LEFT INTO RICHMOND ROAD, TURN RIGHT RA ROAD TO APPROVED TAXI STOP IN SWANFIELD ROAD, W	DROP T ROAD	LEFT KING DINGANE BORABORA TURN AROUND BACK TO KING URN LEFT MANGOSUTHU HIGHWAY PICK 'N DROP PRINCE AND PROCEED INTO AND ALONG THE WESTERN FREEWAY (N3) LEXANDRA ROAD, CLARK ROAD RIGHT INTO MOSS ROAD RIGHT D, AND RETURN ALONG THE SAME ROUTE TO UMLAZI NORTH TAXI

		transport Department: Transport Province of KwaZulu-Natal		GAZETTE LGKZNG23-2019-SEP REGION: ALL	
1)	Application Nur	nber: APP0115009	2)	Gazette Number: LGKZNG23-2019-SEP	
3)	Applicant: SIPH ID NO. 58041359	O STEVE XABA	4)	Applicant Address: P.O BOX 9560 MADADENI 2951	
5)	Existing Licence ID NO. NOT APP	e Holder: NOT APPLICABLE PLICABLE	6)	Existing Licence Holder Address: NOT APPLICABLE	
7)	Type of applicat	ion: NEW OPERATING LICENCE	8)	Operating Licence Number: 251525	
9)	Vehicle Type: M		10)	1 X 9-16 (SEATED) + 0 (STANDING)	
11)	Region: AMAJU	BA	-		
12.1	2100F51205S210	0057657 - NEWCASTLE TO VEREENIGING			
	AND TURN LEFT ENTER THE GEN	TO ROAD R34 TURN RIGHT TO R103 AND TURN LEF	T TO R51 AND 1 AND TURN LEF	TO 34 KIRKLAND STREET AND TURN LEFT TO 31 ALLEN STREET TURN RIGHT TO ROAD N3 AND TURN LEFT R54 TO VEREENIGING T TO UNION STREET AND TURN LEFT TO BEACON FIELD ENTER TO	
12.2	2100F521004P10	0057664 - NEWCASTLE TO DUNDEE.			
	TURN RIGHT EN	ITER ALLEN STREET, PROCEED TURN LEFT TO N11 F PRUT TURN LEFT TO DUNDEE ENTER LANDMAN STR	PROCEED STRA	ENTER VOORTREKKER STREET TURN LEFT TO KIRKLAND STREET, NGHT TURN LEFT TO R621 VIA NDH ENTER PROCEED STRAIGHT I ENTER DUNDEE APPROVED TAXI RANK RETURN WITH SAME	
12.3	FROM MADADE VOORTREKKER LEFT INTO N111 INTERSECTION BP GARAGE ON STRAIGHT VIA M	STREET, TURN LEFT AT KIRKLAND STREET, TURN F ROAD PROCEED STRAIGHT TURN RIGHT TO P483 RC ENTER R34 ROAD PROCEED STRAIGHT TURN LEFT. ROAD TO VRYHEID, TURN RIGHT AT CROSS ROADS	RIGHT AT ALLEN DAD VIA BLAAUE AT BLOODRIVEI BEFORE ENTE EA PROCEED S	KI RANK PROCEED ACROSS TERMINUS STREET INTO I STREET PROCEED STRAIGHT VIA ARBOR PARK SUBURB, TURN BOSCH OSIZWENI TO UTRECHT, TURN RIGHT AT UTRECHT ROAD R ENTER R33 ROAD AND R34 PROCEED STRAIGHT VIA STILWATER RING VRYHEID PROCEED ON R34 ROAD VIA VRYHEID PROCEED STRAIGHT ON R34 ENTER EMPANGENI MAIN ROAD TURN RIGHT AT PUTE TO MADADENI SECTION 6 NEWCASTLE.	
12.4	FROM NEWCAS TURN RIGHT EN			ENTER VOORTREKKER STREET TURN LEFT AT KIRKLAND STREET, T, TURN LEFT ENTER LADYSMITH APPROVED TAXI RANK RETURN	
12.5	2100F52202BQ0	0057623 - NEWCASTLE TO NEWCASTLE (IMPONDO/B	AHLOKAZI)		
12.6	FROM NEWCASTLE APPROVED TAXI RANK, TURN RIGHT AT TERMINUS STREET, TURN LEFT AT GURTHERLAND STREET, TURN RIGHT AT SCOTTS STREET, VIA PICK N PAY SHOPPING CENTRE, PROCEED STRAIGHT VIA CAPRICORNA HOTEL, ENTER BOUNDARY STREET AT LENOXTON TOWNSHIP, PROCEED VIA CALTEX GARAGE (PETROL), VIA RICHVIEW CIVIC HALL, VIA BABS SCRAP YARD, VIA NCANDU COMBINED SCHOOL, TURN LEFT AT CHEMSFORD ROAD, VIA FARMERS ASSOCIATION AUCTION SALE, TURN RIGHT TO ROAD DO2 TO EKUSENI YOUTH DEVELOPMENT CENTRE, ENTER CHEMSFORD ROAD, PROCEED STRAIGHT. AT CHEMPSFORD DAM, TURN RIGHT INTO ROAD R621 TO BAHLOKAZI HIGH SCHOOL. RETURN WITH THE SAME ROAD R621 FROM HAIGH SCHOOL VIA CHEMSFORD WATER WORKS. RETURN WITH THE SAME ROUTE FROM GIJIMA SCHOOL R621, TURN RIGHT AT CHELMSFORD DAM. RETURN WITH THE SAME ROUTE TO NEWCASTLE APPROVED TAXI RANK.				
12.0	FROM NEWCAS	0057662 - NEWCASTLE TO NORMANDEEN TLE TAXI RANK EXIT WITH TERMINUS STREET TURN TH ROAD P39 TO NORMANDIEN PICK AND DROP RE'		THERLAND STREET TURN RIGHT WITH SCOTT STREET TO S SAME ROUTE.	
12.7	FROM NEWCAS TURN RIGHT TO	N11, TURN LEFT TO HELPMEKKAR, TURN TO PETER	RS ROAD, TURN	LEFT TO KIRKLAND STREET, TURN RIGHT ENTER ALLEN STREET, RIGHT TO COLENSE ROAD, TURN LEFT TO R103, ENTER RT TAXI RANK. RETURN WITH THE SAME ROUTE TO NEWCASTLE.	
12.8	FROM NEWCAS STREET, TURN INDUSTRIAL, TU	RIGHT ENTER ALLEN STREET, TURN LEFT TO N11, T	URN LEFT TO H	ENTER VOORTREKKER STREET, TURN LEFT TO KIRKLAND ELPMEKKAR ROAD, TURN RIGHT TO PETERS ROAD THROUGH CHURCH STREET, TURN LEFT TO EAST STREET ENTER NEWCASTLE.	
12.9	FROM NEWCAS KIRKLAND STRE PETERS ROAD,	ET, TURN RIGHT ENTER ALLEN STREET PROCEED S TURN RIGHT TO COLENSO ROAD, TURN LEFT TO R1 GHT TO MNGENI ROAD ENTER APPROVED DURBAN	STRAIGHT, TURI 03, TURN LEFT	, TURN RIGHT AT VOORTREKKER STREET, TURN LEFT INTO N RIGHT TO N11, TURN LEFT TO HELPMEKKAR, TURN RIGHT TO TO N3, TURN LEFT TO ALICE STREET, TURN LEFT TO ALBERT INER OF UMNGENI ROAD AND OSBORN ROAD. RETURN WITH THE	
12.10	2100F522076110 MADADENI TO S FROM MADADE UTRECHT, TURI RIVER ENTER R STRAIGHT VIA E ENTER R618 RC	57639 - NEWCASTLE TO NONGOMA ECTION 6 IN NEWCASTLE TO NONGOMA. NI SECTION 6 PROCEED STRAIGHT TO CAVAN FARM N RIGHT AT UTRECHT ROAD INTERSECTION ENTER I 33 AND R34 TO VRYHEID PROCEED STRAIGHT AT CI HEKUZULU TOWNSHIP ENTER R69 ROAD LOUWSBU	R34 ROAD PRO ROSS ROADS B IRG, PROCEED	LEFT ROAD INTERSECTION ENTER P483 ROAD, VIA OSIZWENI TO CEED STRAIGHT VIA NHLAZADELO SCHOOL, TURN LEFT AT BLOOD EFORE REACHING VRYHEID ON REACHING R34 ROAD PROCEED STRAIGHT VIA DRIEFONTEIN, VIA CORONATION, TURN RIGHT 'OWN PROCEED STRAIGHT ENTER NONGOMA TAXI RANK, RETURN	
12.11	FROM APPROVE KIRKLAND STRE RIGHT INTO P48	ET, TURN RIGHT AT ALLEN STREET PROCEED STRA 13 ROAD VIA OSIZWENI ROAD TO UTRECHT, TURN RI R CROSSROAD PROCEED ACROSS R33 ROAD ENTE	AIGHT, VIA ARBO IGHT AT UTREC	NUS STREET INTO VOORTREKKER STREET, TURN LEFT AT DR PARK SUBURB, TURN LEFT ENTER N11 ROAD THEN TURN HT ROAD INTERSECTION ENTER R34 ROAD. PROCEED STRAIGHT NQUTHU APPROVED TAXI RANK DESTINATION, RETURN SAME	

		<b>transport</b> Department: Transport	GAZETTE LGKZNG23-2019-SEP
	And	Province of KwaZulu-Natal	REGION: ALL
12.12	FROM APPROVI KIRKLAND STRI INTO P483 ROA BLOOD RIVER F STRAIGHT ON T	EET, TURN RIGHT AT ALLEN STREET PROCEED STRA D VIA OSIZWENI TO UTRECHT, TURN RIGHT AT UTRE PROCEED STRAIGHT ACROSS R33 ROAD ENTER P54 I "HAT ROAD ENTER MONDLO. TURN LEFT TO MONDLO	ACROSS TERMINUS STREET INTO VOORTREKKER STREET, TURN LEFT AT IGHT, VIA ARBOR PARK SUBURB. TURN LEFT ENTER N11 ROAD, TURN RIGHT CHT ROAD INTERSECTION ENTER ROAD R34 ROAD. PROCEED STRAIGHT AT ROAD TO NQUTHU, TURN LEFT AT KWAGRACE SHOPPING CENTRE PROCEED ) TAXI RANK. RETURN SAME ROUTE TO NEWCASTLE.
12.13	FROM NEWCAS ACROSS TERMI PROCEED STRA TURN LEFT AT (	INUS STREET, INTO VOORTREKKER STREET, TURN LI AIGHT VIA ARBOR PARK SUBURBS, TURN LEFT ENTEF	VRYHEID FROM NEWCASTLE TAXI RANK IN NEWCASTLE PROCEED STRAIGHT EFT AT KIRKLAND STREET, TURN RIGHT AT ALLAN STREET (MAIN STREET) R N11 ROAD PROCEED STRAIGHT, TURN RIGHT INTO P483 PROCEED STRAIGHT JRN THE SAME ROAD TO CAVERN ROBOT, TURN LEFT AT ROBOT, ENTER P483 INTERSECTION ENTER R34 ROAD PROCEED.
12.14	2100F571005R1	0057656 - NEWCASTLE TO FRANKFORT	
	AND TURN LEFT	TLE TAXI RANK EXIT WITH VOORTREKKER STREET A T TO ROAD R34 TURN RIGHT TO R103 AND TURN LEF EET ENTER INTO APPROVED TAXI RANK IN FRANKFO	ND TURN LEFT TO 34 KIRKLAND STREET AND TURN LEFT TO 31 ALLEN STREET T TO R34 ENTER WITH BACK STREET FRANKFORT WITH RIGHT AND TURN RIGHT RT AND RETURN USING THE SAME ROUTE.
12.15	FROM NEWCAS		JRN LEFT TO 34 KIRKLAND STREET TURN LEFT TO 31 ALLEN STREET AND TURN STREET AND TURN RIGHT WITH CILLERS STREET TO APPROVED VREDE TAXI
12.16	FROM NEWCAS		FT TO 34 KIRK STREET TURN LEFT TO31 ALLEN STREET AND TURN LEFT TO ROVED MEMELSDORP TAXI RANK AND RETURN USING THE SAME ROUTE.
12.17	2100F58100MX1	0057650 - NEWCASTLE TO WITBANK	
	ENTER VOLKRU R39 TO MARGE CLER STREET T	JST WITH LAINGSNEK STREET TO AMESFOORT N11 E ZON ENTER WITH R39 TURN RIGHT TO R17 TURN LEF	D TURN LEFT TO 34 KIRKLAND STREET AND TURN LEFT INTO 31 ALLEN STREET INTER WITH SCHEOING STREET TURN LEFT TO SYBRAND VAN NIE KERK STREET T TO R39 TO BETHAL ENTER WITH R545 CHURCH STREET TURN RIGHT WITH JAD TO WITBANK ENTER WITH PROVINCIAL STREET TURN RIGHT TO D APPROVED WITBANK TAXI RANK AND RETURN.
12.18	FROM NEWCAS STRAIGHT. TUP STRAIGHT TO C PROCEED STRA	IN LEFT AT KIRKLAND STREET, TURN LEFT INTO ALLE CHARLESTOWN ENTER LANGS NEL STREET AT VOLKF AIGHT TO VUKUZAKHE TOWN SHIP PROCEED ALONG	GHT AT VOORTREKKER STREET, TURN LEFT INTO ALLEN STREET PROCEED EN STREET PROCEED STRAIGHT, TURN LEFT NEAR RTI OFFICE ROAD PROCEED RUST PROCEED STRAIGHT, TURN RIGHT AT DE KOCK STREET INTO R543, R543 ENTER VAN REBECK STREET AT WAKKERSTROOM, TURN LEFT AT KRUGEF 154 PROCEED STRAIGHT VIA DUIKERS DORP (MABLOLA)
12.19	2100F58201I410	057649 - NEWCASTLE TO PIET RETIET	
	AND TURN LEF	T VOLKRUST ROAD N11 ROAD TO VOLKRUST WITH LA ER WITH R543 TO PIET RETIEF ENTER WITH KRUGER	ND TURN LEFT TO R34 KIRKLAND STREET AND TURN LEFT TO 31 ALLEN STREET NINGSNEK STREET AND TURN RIGHT TO ROAD R543 TO WAKKERSTROOM TO STREET AND TURN WITH WEST END STREET AND TURN LEFT WITH BRAND ED TAXI RANK IN PIET RETIEF AND RETURN USING THE SAME ROUTE.
12.20	FROM NEWCAS ENTER TO VOLI TO MARGEZON SCHWEPING ST	KRUST WITH LAINGSNEK TO AMEEFOORT N11 ENTEF I ENTER WITH R39 TURN RIGHT TO R17, TURN RIGHT	D TURN LEFT TO R34 KIRKLAND STREET AND TURN LEFT TO 31 ALLEN STREET R WITH SCHEPING STREET, TURN LEFT TO SYBRANDS VAN NIE KERK STREET R38 TO R39 TO BETHAL TURN LEFT N17 ERMELO ROAD ENTER TO BETHAL NND TURN RIGHT TO CLER STREET TO APPROVED TAXI RANK TO BETHAL AND
12.21	2100F582026010	0057648 - NEWCASTLE TO ERMELO	
	AND TURN LEFT ERMELO WITH	T TO JOIN N11 ROAD TO VOLKRUST ENTER TO VOLKE	ND TURN LEFT TO 34 KIRKLAND STREET AND TURN LEFT TO 31 ALLEN STREET RUST WITH LAINGSNEK STREET AREMESFORT ENTER WITH N11 ROAD TO AND TURN LEFT TO ENNIS STREET AND TURN RIGHT TO NAUDE STREET TO JTE.
12.22	FROM NEWCAS	DAD VOLKRUST ENTER TO VOLKRUST WITH LAINGNE	IN LEFT TO R34 KIRKLAND STREET AND TURN LEFT TO 31 ALLEN STREET, TURN EK STREET, TURN LEFT TO SAREL CILLIERS STREET AND TURN RIGHT INTO VES STREET, TURN RIGHT TO LAINGSNEK STREET RETURNING USING THE SAME
2.23		10057647 - NEWCASTLE TO SECUNDA	
	TURN LEFT TO RIGHT TO DANE TO BOUMANN S	JOIN N11 ROAD TO VOLKRUST ENTER TO VOLKRUST PIENAAR STREET ROAD R23 ENTER TO STANDERTON STREET R50 AND TURN RIGHT TO ROAD R546 AND TU	IRN LEFT TO R34 KIRKLAND STREET AND TURN LEFT TO 31 ALLEN STREET AND WITH LAINGSNEK STREET AND TURN LEFT TO JOUBERT STREET AND TURN I WITH BOTHA STREET AND TURN RIGHT TO LOMBATH STREET AND TURN LEFT INR RIGHT TO A LUTHULI STREET AND TURN LEFT TO SOKODIBENG ENTER TO WITH ETTINNE ROSSEAU RETURNING THE SAME ROUTE.
12.24	2100F58207B61	0057659 - NEWCASTLE TO AMERSFOORT	
		OLKRUST ENTER VOLKRUST WITH LAINGSNEK STRE	LEFT WITH 34 KIRKLAND STREET AND TURN LEFT TO 31 ALLEN STREET AND JOIN ET N11 AMERSFOORT ENTER WITH SCHEDING STREET INTO APPROVED TAXI
12.25	FROM TAXI RAI STREET, PROCI TURN RIGHT IN STRAIGHT VIA A	EED STRAIGHT TURN RIGHT AT DRAKENSBURG DRIV TO AMETHYST ROAD PROCEED STRAIGHT TURN RIG	OWNLANDS EKKER STREET TURN LEFT INTO KIRKLAND STREET, TURN LEFT INTO ALLEN TE PROCEED STRAIGHT, VIA MONTE VISTA, TURN LEFT INTO AQUAMARINE DRIVE HT AT DRAKENSBURG DRIVE, TURN LEFT INTO VICTORIA ROAD PROCEED JRN RIGHT AT ROBOT INTO ALLEN STREET PICK AND DROP TO AND FROM.

		transport		GAZETTE
22		Department:		LGKZNG23-2019-SEP
		Transport Province of KwaZulu-Nata	al	REGION: ALL
	SALINE SALE			
12.26	FROM NEWCAS (MAIN STREET) OSIZWENI, UTRI INTERSECTION PROCEED ON R	PROCEED STRAIGHT TO ARBOR PAR ECHT TURN RIGHT AT UTRECHT ROA ENTER R33 AND R34 PROCEED STRA 34 TO BHEKZULU TOWNSHIP ENTER	ACROSS TERMINUS STREET TURN LEFT AT KIRK IK SUBURB TURN LEFT ENTER N11 ROAD, PROCE DI INTERSECTION ENTER R34 ROAD PROCEED SI NIGHT TO STILWATER BP GARAGE TURN RIGHT A' R69 ROAD TO LOUWSBURG TURN LEFT AT ROAL NTER PONGOLA TAXI RANK RETURN SAME ROUT	ED STRAIGHT TURN RIGHT INTO R483 TO TRAIGHT TURN LEFT AT BLOODRIVER ROAD T CROSS ROAD BEFORE REACHING VRYHEID ) INTERSECTION ENTER R66 ROAD TO MAGUDU,
12.27	FROM NEWCAS ALLEN STREET R621 ROAD TO S	PROCEED STRAIGHT TO ARBOR PAR	REET, TURN LEFT AT VOORTREKKER STREET TU RK SUBURB, TURN RIGHT INTO N11 ROAD PROCE TRAIGHT TURN RIGHT ENTER DANNHAUSER TOV	ED STRAIGHT TO BALLENGICH TURN LEFT INTO
12.28	2202BQ2207B50	0057663 - NEWCASTLE TO UTRECHT		
	LEFT TO JOIN N SAME ROUTE.	11 ROAD TURN RIGHT TO UTRECHT F	NSTREET TURN LEFT TO 34 KIRKLAND STREET AN ROAD AND TURN LEFT TO UTRECHT INTO APPRO	
12.29	FROM NEWCAS KIRKLAND STRE STRAIGHT, TUR STRAIGHT, TUR PROCEED STRA	EET, TURN RIGHT AT ALLEN STREET I N RIGHT INTO P483 VIA OSIZWENI TC N LEFT AT BLOOD RIVER ENTER R33	ERSBURG FACROSS TERMINUS STREET INTO VOORTREKKE PROCEED STRAIGHT VIA ARBOR PARK SUBURB, UTRECHT, TURN RIGHT AT UTRECHT ROAD INTE ROAD AND R34 PROCEED STRAIGHT TO VRYHEII TERSBURG TURN RIGHT AT KRUGER STREET PRO	TURN LEFT ENTER N11 ROAD PROCEED RSECTION ENTER R34 ROAD PROCEED D, TURN LEFT AT STILWATER BP GARAGE
12.30	STRAIGHT, TUR N11 ROAD PROC ROAD PROCEEL GARAGE PROCE	N LEFT AT KIRKLAND STREET, TURN CEED STRAIGHT, TURN RIGHT INTO F D STRAIGHT, TURN LEFT AT BLOOD F	ANK, PROCEED STRAIGHT ACROSS TERMINUS ST RIGHT AT ALLEN STREET PROCEED STRAIGHT V 2483 VIA OSIZWENI TO UTRECHT, TURN RIGHT AT RIVER ENTER R33 ROAD AND R34 PROCEED STRA PAULPIETERSBURG TURN RIGHT AT KRUGER ST TE TO NEWCASTLE.	IA ARBOR PARK SUBURB, TURN LEFT ENTER UTRECHT ROAD INTERSECTION ENTER R34 IGHT TO VRYHEID, TURN LEFT AT STILWATER BF
12.31	FROM NEWCAS TO JOIN ROAD N STREET ROAD F	N11 TO VOLKRUST TO ENTER VOLKR	KER STREET TURN LEFT TO R34 KIRKLAND STREE UST WITH LAINGSNEK STREET AND TURN LEFT T A STREET TURN RIGHT TO VRY STREET ENTER T	O JOUBERT AND TURN RIGHT TO DANPIENAAR
12.32	2202BQ8203FF1	0189337 - NEWCASTLE TO WITBANK		
	ENTER VOLKRU	IST WITH LAINGSNEK STREET TO AM	KER STREET AND TURN LEFT TO 34 KIRKLAND ST ESFOORT N11 ENTER WITH SCHEOING STREET T O R17 TURN LEFT TO R39 TO BETHAL ENTER WIT	URN LEFT TO SYBRAND VAN NIE KERK STREET
12.33	FROM MADADER PASS MAGISTRA STATION KARBO	ATE OFFICE PROCEED TO TURN RIGH	SALE, TURN RIGHT BETWEEN SECTION 5 AND SE HT AT INGAGANE RIVER PROCEED TO MATUKUZA 1 AND TURN RIGHT INTO ALLEN STREET TO NEW	ROBOT PROCEED STRAIGHT TO RAILWAY
12.34	2202BR2100F50	0057611 - MADADENI TO NEWCASTLE		
	RIVERSIDE HOU SECTION 1 RAN PROCEED STRA STATION MADAI STATION MATUH ENTER ROAD N NEWCASTLE, TU	JSING AT FOUR WAY STOP PROCEED K PROCEED STRAIGHT, TURN LEFT & JGHT, TURN RIGHT EMBONGOLWENI DENI AT ROBOT, TURN RIGHT TO ING KUSA NEW TOWNSHIP AT KEYWAY M 11 AND TURN RIGHT INTO ALLEN STF	IENT HOUSING AND THE RIVERSIDE PROCEED ST 9 STRAIGHT VIA METHODIST CHURCH VIA SECTIO NT KWAMAVUSO CORNER HOUSE PROCEED STRA CHURCH, VIA BP GARAGE, VIA AMAJUBA DISTRIC IGADRE INTERSECTION, TURN RIGHT AT THE ROE IOTORS (MATUKUSA) ROBOT PROCEED STRAIGH TEET TO NEWCASTLE, VIA ARBOR PARK TOWN HG NR RIGHT AT VOORTREKKER STREET PROCEED S INI TOWNSHIP.	N 1 CLINIC AND TAXI RANK, TURN RIGHT AT NIGHT, TURN LEFT AT LUTHERAN CHURCH IT OFFICE IKHWEZI SECTION AND VIA SAPS IOT CROSSING INGAGANE RIVER VIA RAILWAY IT VIA RAILWAY STATION KARBOCHEM, TURN LEF JUSES, PROCEED ON ALLEN STREET ENTER
	OR			
	ENGINEERING II KARDBRO TEST TURN RIGHT AT RIGHT INTO VOO	NDUSTRY. PROCEED STRAIGHT VIA E 'ING STATION, TURN RIGHT ENTER H. ' BP GARAGE AND BRAD LOWS FURN	ERT WESSELS ROAD VIA EMABHODINI NEWCAST ENGINE GARAGE. VIA FOUR WAY STOP PROCEED ARDWICK STREET, TURN LEFT AT KINGS HOTEL I ISHERS, INTO ALLEN STREET PROCEED STRAIGH AIGHT ACROSS TERMINUS STREET ENTER NEWC	I STRAIGHT, TURN RIGHT AT ROBOT VIA NTO HARDING STREET PROCEED STRAIGHT, IT, TURN LEFT AT KIRKLAND STREET, TURN
12.35	FROM MADADER COLLEGE, MAGE KWASBALI TAVE STRAIGHT TO B INGAGANE ROA (MATUKUSA) RC NEWCASTLE IN	ISTRATE OFFICE. OR FROM MADADE ERN (BETWEEN 2 AND 3), TURN LEFT P GARAGE, AMAJUBA DISTRICT MUN D INTERSECTION. TURN RIGHT AT TH 2BOT PROCEED STRAIGHT TO FAILW TO ARBOR PARK TOWN HOUSES, PRI ER STREET PROCEED ACROSS TERI	EWCASTLE URN LEFT INTO BEER WHOLESALE, TURN RIGHT IN LIBRARY, TURN RIGHT TO ROAD INTERSECTIO METHODIST CHURCH, PROCEED TO SECTION 1 ( INCIPALITY OFFICE, IKHWEZI SECTION/POLICE ST. HE ROBOT CROSSING INGAGANE RIVER TO MATU AY STATION KARBOCHEM. TURN LEFT ENTER RC OCEED ON ALLEN STREET ENTER NEWCASTLE. T MINUS STREET ENTER APPROVED NEWCASTLE T	N BETWEEN SECTION 2 AND 3, TURN LEFT TO ELINIC, KHUZANI SHOPPING CENTRE, PROCEED ATION, TURN RIGHT AT ROBOT, TURN RIGHT TO IKUSA NEW TOWNSHIP AT KEYWAY MOTORS DAD N11 AND RIGHT INTO ALLEN STREET TO URN LEFT AT KIRKLAND STREET, TURN RIGHT
12.36	FROM N SECTIC CLINIC OR RIGH MUZIKAYISE JUI BREWERY VIA V CENTRE. AT RO INGAGANE ROB ROAD. VIA LIGH LEFT AT KIRKLA	IT. TURN RIGHT ENTER M SECTION. T NIOR PRIMARY, TURN RIGHT ENTER JIRGINIA SUPERMARKET, VIA MADAD IBOT TURN RIGHT ENTER MAIN ROAD IOT CROSS-OVER INGAGANE RIVER T T AND TEXTILE INDUSTRIES EMABHC	GHT ENTER P SECTION ENTER ROAD FROM P1 S: TURN RIGHT AT ROAD INTERSECTION VIA DEDANI L SECTION STRAIGHT TURN LEFT ON ROAD BETV ENI LIGHT INDUSTRIES, VIA BINDA HARDWARE MI P483 FROM NEWCASTLE TO OSIZWENI, BUFFALL TURN LEFT AT KEYWAY MOTORS ROBOT INTO AS DDINI TO NEWCASTLE VIA PROTECTION SERVICE REKKER STREET PROCEED ACROSS TERMINUS S	GIFUNDE HIGH SCHOOL, TURN LEFT VEEN SECTION 7 AND SECTION 6 TO MADADENI YOMUHLE TAXI RANK AND COMMUNITY D FLATS AND UTRECHT TO NEWCASTLE AT IPHEPHE ROAD ENTER ALBERT WESSELS TURN RIGHT ALLEN STREET PROCEED TURN

		<b>transport</b> Department: Transport Province of KwaZulu-Natal		GAZETTE LGKZNG23-2019-SEP REGION: ALL
12.37	FROM R-SECTIC VIA ZENZELE SI AMAJUBA TECH SERVICE, TURN ASIPHEPHE RO/ ALTERNATIVE R FROM EGESINI SCHOOL, TURN SUPERMARKET AMAJUBA TECH STRAIGHT, VIA I PROTECTION SI	IOPPING COMPLEX, VIA MADADENI HC NOLOGY CENTRE, TURN LEFT ENTER LEFT AT INGAGANE INTERSECTION R AD, PROCEED STRAIGHT ENTER ALBEI OUTE SECTION 7 R VIA KHULAKAHLE CRÈCH LEFT AT L POST OFFICE BOX, TURN LI VIA MADADENI HOSPITAL, TURN RIGH NOLOGY, TURN LEFT, ENTER SECTION KHWEZI STATION, TURN RIGHT AT ASI ERVICES, TURN RIGHT, ENTER ALLEN 3 STREET, PROCEED ACROSS TERMINA	TER ROAD BETWEEN R-SECTION AND SECTION 6 ISPITAL, TURN RIGHT AT INTERSECTION, VIA CRI SECTION 2, VIA AMAJUBA COLLEGE, VIA MAGISTI OBOT ROAD 483, VIA MATUKUSA NEW SETTLEME RT WESSELS ROAD, VIA EMABHODINI TEXTILE AN E, VIA MCEBOWOLWAZI PRIMARY SCHOOL, TURN ET AT HOUSE L597, TURN RIGHT AT MAZULU HIG TAT ROAD INTERSECTION, VIA CRIPPLE CENTRI V 2 ROAD, VIA AMAJUBA COLLEGE, VIA MAGISTRA PHEPHE ROAD, ENTER ALBERT WESSELS ROAD, STREET, PROCEED STRAIGHT, TURN LEFT AT KIR AL STREET, ENTER NEWCASTLE APPROVED TAXI	PPLE CENTRE AND VIA CIRCUIT OFFICE, VIA RATES OFFICES AND MADADENI POLICE INT, AT AMATUKUSA ROBOT, TURN RIGHT INTO ID LIGHT INDUSTRIES. IN RIGHT AT MCEBOWOLWAZI PRIMARY HISCHOOL, TURN LEFT AT ZENZELE E, VIA EDUCATION CIRCUIT OFFICE, VIA ITES OFFICE AND SAPS STATION, PROCEED VIA AMABHODINI PROCEED STRAIGHT, VIA KILAND STREET, TURN RIGHT AT
12.38	2202BR2100F500 LISTER FARM/SI THEKU RIVER/B AT MKHULUKHU TURN LEFT AT L ENTERPRISE, TI MATERIAL SUPP NEWCASTLE TO ALBERT WESSE RIGHT INTO ALL	0057619 - MADADENI (LISTER FARM) TC ZANANI SCHOOL GRAVEL ROAD, VIA S UTHELEZI SHOP 1087, VIA HLONIPHAN LU STORE, TURN RIGHT AT KUSAKUS, OKOTHWAYO BRICK BLOCKS, TURN R JRN RIGHT AT MADADENI BREWERY V PLY STORE, STRAIGHT MOYOMUHLE T, OSIZWENI UTRECHT- STRAIGHT ACR I S DRIVE OR STRAIGHT, VIA RAIGHT ALWAY	SIZAMOKUHLE PRIMARY, VIA FAMILY PACK STORI I REST ON THE RIGHT, ENTER P 1 SECTION (MTN ASOMETHING XM SECTION, VIA EYAKHO COMPLI IGHT AT EKHAMDUZE LIQUOR STORE L SECTION IA VIRGINIA SUPERMARKET, VIA MADADENI LIGH AXI RANK VIA COMMUNITY CENTRE. AT ROBOT T OSS INGAGANE RIVER ROBOT TO THE NEXT ROB STATION KARBOCHEM OFF-RAMP, TURN LEFT E HT INTO TOWN (ALLEN STREET) TURN LEFT A TK	ARIAL) BUHLEBOMSHADO SHOP, TURN LEFT EX GO STRAIGHT VIA EKUPHAKAMENI STORE, I, VIA MADODA BUTCHERY AND CAFÉ IT TEXTILE INDUSTRIES, VIA BINDA BUILDING URN RIGHT ENTER MAIN ROAD FROM OT VIA KEYWAY MOTORS, RETURN RIGHT TO NTER N11 ABOUT 1 KILOMETER DRIVE TURN
12.39	FROM P1 SECTI RIGHT ENGULUI LEFT AT LOKOT INTERSECTION, AT EYETHU MO CENTRE ENTER CRIPPLE CENTF MAGISTRATES ( MATUKUSA NEV EMABHODINI PF VIA KADBRO VE PROCEED STRA TURN LEFT AT H	BENI ÖR KUSAKUSA ENTER M-SECTION HWAYO BRICK & TILE SUPPLY, TURN F ENTER ROAD BETWEEN SECTION 7 (L ROAD BETWEEN SECTION 5 MADADEI ROAD BETWEEN SECTION 5 MADADEI RE, VIA CIRCUIT OFFICE, VIA AMAJUBA OFFICE, VIA MADADENI POLICE STATIC V SETTLEMENT, TURN RIGHT KEYWAY NOCEED STRAIGHT VIA ENGINE GARAG HICLE TESTING ENTER HARDWICK STI IGHT, TURN LEFT KINGS HOTEL ENTEI	MAKHULUKHULU SUPERMARKET, TURN LEFT AT N 7, VIA EYAKHO SHOPPING COMPLEX PROCEED IGHT AT EKHAMDUZELIQUOR STORE ENTER L SI 0 AND SECTION 6, TURN LEFT PROCEED STRAIG N ROAD BETWEEN MADADENI HOSPITAL AND SE NI HOSPITAL, PROCEED STRAIGHT TURN RIGHT I TECHNOLOGY CENTRE PROCEED STRAIGHT TURN RIGHT I NO PROCEED STRAIGHT ACROSS ROBOT, TURN F ROBOT ENTER ASIPHEPHE ROAD PROCEED STF E, PROCEED STRAIGHT ACROSS 4 WAY STOP T E, PROCEED STRAIGHT ACROSS 4 WAY STOP T E, PROCEED STRAIGHT ACROSS 4 WAY STOP T A HARDING STREET PROCEED STRAIGHT, TURN NORTREKKER STREET PROCEED STRAIGHT, TURN	STRAIGHT VIA EKHAMDUZE STORE, TURN ECTION PROCEED, STRAIGHT TURN RIGHT, AT HT, VIA AMAZULU HIGH SCHOOL, TURN LEFT CTION 6, TURN LEFT AT ZENZELE SHOPPING ENTER ROAD SECTION 5 AND OPEN VELD, VIA RN LEFT, VIA AMAJUBA COLLEGE, VIA RIGHT ON P483 ROAD, TO NEWCASTLE, VIA AIGHT ENTER ALBERT WESSELS DRIVE, VIA URN RIGHT AT ROBOT INTO FARADAY STREET, CRESCENT TURN RIGHT AT HARDWICK STREET LEFT. ALLEN STREET PROCEED STRAIGHT,
12.40	FROM KWABES: AND 5), VIA WAL MAGISTRATES ( RAILWAY STATI STATION/NEWC STREET ENTER (ISCOR PTY LTC TURN RIGHT AT RIGHT PROCEEI TURN RIGHT TO TURN LEFT ENT ENTER NEWCAS	L TO WALL SHOP, VIA SURGERY, VIA E DFFICE, VIA POLICE STATION, TURN RI DN, VIA KARBOCHEM, TURN LEFT OR E ASTLE HIGH SCHOOL, TURN LEFT AT K APPROVED NEWCASTLE TAXI RANK. F ), TURN OFF. TURN LEFT AT EMATSHE T-JUNCTION, TURN LEFT AT ROBOT B O N ROAD, VIA SECTION 5, AMAJUBA INGAGANE INTERSECTION, AT KEWW ER ROAD 11 AND TURN RIGHT INTO AI STLE, TURN LEFT AT KIRKLAND STREE	D NEWCASTLE L, VIA EGESINI, RIGHT AT ROAD INTERSECTION, ZINCWADINI, VIA MAZIBUYE TESTING STATION, L GHT AT INGAGANE INTERSECTION AND ROBOT ENTER N11 ROAD, TURN RIGHT AT ALLEN STREE' (IRKLAND STREET, TURN RIGHT AT VOORTREKK RETURN WITH SAME ROUTE TO MADADENI TOWN NI AMHLOPHE PROCEED STRAIGHT VIA OLD KZT EER WHOLESALE, ENTER ROAD BETWEEN SECT COLLEGE, MAGISTRATES OFFICE AND POLICE S AY MOTORS (MATUKUSA) ROBOT PROCEED STR LEN STREET TO NEWCASTLE. VIA ARBOR PARK T, TURN RIGHT AT VOORTREKKER STREET PROC MME ROUTE TO MADADENI TOWNSHIP.	LEFT OF RIGHT VIA AMAJUBA COLLEGE, VIA AT KEYWAY MOORS PROCEED STRAIGHT VIA T, VIA ARBOR PARK, POLICE ER STREET PROCEED ACROSS TERMINUS ISHIP OR FROM BESTER STOP T-DISJUNCTION DEPOT, VIA WORLD OF PRAISE CHURCH, ION 2 EAST AND SECTION 5 WEST, TURN TATION PROCEED TO INGAGANE T-JUNCTION, AIGHT VIA RAILWAY STATION KARBOCHEM, TOWN HOUSES, PROCEED ON ALLEN STREET
12.41	FROM KWAHOF RIVERSIDE HOU SECTION 1 RAN PROCEED STRA STATION MADAI NEW TOWNSHIF AND TURN RIGH LEFT AT KIRKLA SAME ROUTE TI LEFT AT KIRKLA SAME ROUTE TI TEXTILE INDUST RIGHT AT ROBC PROCEED STRE STREET, TURN F RETURN WITH S	SING AT FOUR WAY STOP PROCEED S K PROCEED STRAIGHT TURN LEFT AT IGHT TURN RIGHT AT EMBONGOLWEN DENI AT ROBOT TURN RIGHT TO INGAC AT KEYWAY MOTORS (MASTUKUSA) I TI INTO ALLEN STREET TO NEWCASTL ND STREET,TURN RIGHT AT VOORTRE D MADADENI TOWNSHIP.TURN RIGHT / RIES AND HEAVY ENGINEERING INDU IT VIA KARDBRO TESTING STATION.TU IGHT,TURN RIGHT AT BP GARAGE ANI IGHT INTO VOORTRKKER STREET PRI AME ROUTE TO MADADENI TOWNSHIP	IT HOUSING AND THE RIVERSIDE PROCEED STRA STRAIGHT VIA METHODIST CHURCH VIA SECTION KWAMAVUSO CORNER HOUSE PROCEED STRAIG II CHURCH, VIA BP GARAGE VIA AMAJUBA DISTRII SANE INTERSECTION, TURN RIGHT AT THE ROBO ROBOT PROCEED STRAIGHT VIA RAILWAY STATI E, VIA ARBOR PARK TOWN HOUSES, PROCEED ON EXKER STREET PROCEED STRAIGHT ACROSS TE AT KEYWAY MOTORS ROBOT INTO ALBERT WESS STRY), PROCEED STRAIGHT ENGEN GARAGE VIA RN RIGHT ENTER HARDWICK STREET, TURN LEF D BRADROWS FURTHERS, INTO ALLEN STREET PP OCCEED STRAIGHT ACROSS TERMINUS STREET PP OCCEED STRAIGHT ACROSS TERMINUS STREET PP OCCEED STRAIGHT ACROSS TERMINUS STREET PP	11 CLINIC AND TAXI FANK, TURN RIGHT AT GHT TURN LEFT AT LUTHERAN CHURCH CT OFFICE IKHWEZI SECTION AND VIA SAPS T CROSSING INGAGANE RIVER VIA MATUKUSA ON KARBOCHEM, TURN LEFT ENTER ROAD N11 VALLEN STREET ENTER NEWCASTLE, TURN RMINUS STREET TAXI RANK RETURN WITH SWLS ROAD VIA EMABHODINI(NEWCASLE FOUR WAY STOP PROCEED STRAIGHT, TURN T AT KINGS HOTEL INTO HARDING STREET ROCEED STRAIGHT, TURN LEFT AT KIRKLANDS
12.42	FROM KWADAN PRIMARY SCHO VIA ISCOR HOS PROCEED STRA MASONDEZA. AI CLINIC, TURN R SECTION 1 TAXI	OL, PROCEED ACROSS THEKU RIVIA N TEL (INGQAYI HOSTEL) PROCEED STR. IGHT TURN LEFT SHOPRITE CHECKEF TERNAIVE ROUTE FROM KWAMDLALC GHT AT ROAD INTERSECTION PROCEI RANK VIA EKHUZANI, VIA EMBONGOL' CEED STRAIGHT ENTER MAGISTRATE	MASONDEZA) TO MADADENI N ROAD D1335, VIA ZUKA TRUST FARM, TURN LEF MASKRAAL PROCEED STRAIGHT, ENTER SECTION AIGHT TURN LEFT AT EMATSHENI AMHLOPHE, TL SE ENTER CHECKERS APPROVED TAXI RANK OFF DSE CORNER HOUSE PROCEED STRAIGHT VIA CF ED STRAIGHT VIA KWASIBALI TURN LEFT AT MET WENI, VIA BP GARAGE, VIA IKHWEZI SECTION, VIA END WELFARE OFFICE PARKING AND LOAD / OF	I MADADENI, TURN RIGHT AT ISCOR HOSTEL, JRN RIGHT AT CORNER HOUSE KWAMDLALOSE -LOAD AND RETURN WITH SAME ROUTE TO HECKERS SHOPPING CENTER, VIA SECTION 3 HODIST CHURCH PROCEED STRAIGHT VIA A MADADENI POLICE STATION AT THE ROBOT

		<b>transport</b> Department: Transport Province of KwaZulu-Natal	GAZETTE LGKZNG23-2019-SEP REGION: ALL
12.43	2202BR2202BR0	0057621 - MADADENI TO MADADENI (SIBHASHA KILI	SARCHAN)
		TLE TAXI RANK, TURN LEFT INTO TERMINUS STREI T AT ALLEN STREET.	T, TURN RIGHT AT VOORTREKKER STREET, TURN LEFT AT KIRKLAND STREET,
	ALTERNATIVE.		
	HOSPITAL NEW VILLAGE RETUR INGAGANE ROA PROCEED STRA	CASTLE PRISON TURN RIGHT INTO ALLEN STREET, N SAME ROUTE ACROSS N11, LEFT INTO KILBARCH D, TURN LEFT TO KILBARCHEN GOLF CLUB RETURI	T, TURN LEFT AT SUTHERLAND STREET, TURN LEFT AT HOSPITAL VIA PROVINCIAL PROCEED TURN RIGHT INTON11 LADYSMITH ROAD, TURN RIGHT TO INDIAN EN VILLAGE, TURN LEFT AT 4TH AVENUE RETURN SAME ROUTE TURN LEFT INTO I SAME ROUTE TURN LEFT, AT BUTHELEZI STREET VIA OLD POWERSTATION. INGAGANE CLUB INTO 3RD AVENUE AT INGAGANE TOWNSHIP OFFICE RETURN
	ALTERNATIVE.		
	STREET, PROCE HOSPITAL STRE ROAD TO MADA PROCEED STRA	ED STRAIGHT TURN LEFT AT SUTHERLAND STREE ET PROCEED STRAIGHT TURN RIGHT ALLEN STRE DENI, OSIZWENI AND UTRECHT, TURN RIGHT KARE IGHT ENTER VEZIBUHLE SETTLEMENT (KNOWN AS	US STREET, TURN LEFT AT VOORTREKKER STREET, TURN RIGHT AT KIRKLAND T VIA PICK N PAY SHOPPING CENTER VIA TECHNIKON SA. TURN LEFT AT TI VIA ARBOR PARK SUBURB, TURN LEFT ENTER N11 TURN RIGHT INTO P483 OCHEM VIA KARBOCHEM PROCEED STRAIGHT VIA ROY POINT CEMETERY, EMPONGPONGWENI) RETURN WITH THE SAME ROUTE TO NEWCASTLE DALLANGEIGCH AND RETURN AND TURN LEFT TO VEZIBUHLE.
12.44	FROM MADADE	0057631 - MADADENI TO ALL SECTIONS NI SHOPRITE SHOPPING CENTRE TO ALL SECTIONS PRITE SHOPPING CENTRE.	WITHIN MADADENI TOWNSHIP. PICK AND DROP TO AND FROM AND TURN TO
12.45	FROM MADADEI MUNICIPALITY C METHODIST CH AT KWAMABOYJ CLINIC, AND PROS SHOPPING CEN AMAZULU HIGH TURN RIGHT AT MILE STOP, VIA QHUBIMFUNDO HLANGANANI SI (OSIZWENI) ANL HOMES HOUSIN THE THIRD ROA HOUSE, VIA 5 S	VFICES. TURN RIGHT AT BP GARAGE PROCEED ST JRCH. SECTIONS 1 PROCEED STRAIGHT AT FOUR ' V. VIA EHASHINI STOP. VIA ST HOHN CHURCH, TURI DCEED VIA MADADENI LIBRARY, VIA BEER WHOLES TER, TURN RIGHT AND TURN LEFT VIA MADADENI I SCHOOL, TURN RIGHT AT ROAD INTERSECTION (R MADADENI BREWERY VIA MOYOMUHLE TAXI RANK BLAAUBOSCH AREA. TURN RIGHT AT EMPANGENI, S. P. SCHOOL AND VIA XOLANI HIGH SCHOOL. TUR IOPPING CENTRE, PROCEED STRAIGHT, TURN RIGH OS.A.P.S. STATION, TURN LEFT PROCEED STRAIGH G, TURN RIGHT AT MATSHEKETSHENI SECTION, KI D FROM KHUZANI SHOPPING CENTRE, TURN RIGHT	FICE, MADADENI TOWNSHIP, TURN LEFT ENTER ROAD BETWEEN SECTION 2 AND RAIGHT VIA IMBONGOLWENI CHURCH, VIA KHUZANI SHOPPING CENTRE VIA VAY STOP ON ROAD BETWEEN RIVERSIDE HOUSES AND SECTION 3 TURN RIGHT HIGHT AT CHECKERS SHOPPING CENTER VIA CLINIC SECTION 3, TURN LEFT AT ALE DEPORT, VIA MAZIBUYE TESTING STATION. PROCEED STRAIGHT, AT ZENZELE OSPITAL ROAD BETWEEN SECTION 6 AND MADADENI HOSPITAL, TURN LEFT AT DAD BETWEEN SECTION 6 AND SECTION7), VIA MADODA SHOPPING ENTERPRISE, TURN LEFT AT THE ROBOT ENTER ROAD TO OSIZWENI AND UTRECHT VIA NINE FURN LEFT AT THE ROBOT ENTER ROAD TO OSIZWENI AND UTRECHT VIA NINE INGHT AT KWAMASHU STOP. TURN LEFT AT MPHAZIMA RESTAURANT AND HT AT ROAD INTERSECTION VIA OSIZWENI BUSINESS ARE, VIA POST OFFICE I TO TOP TANK, TURN LEFT KWAMBHOKO (SAND SUPPLY DEPORT) VIA LONG KWA BOB SHOPPING CENTRE, AND MASKOPHASINI, TURN LEFT AT DEPOT. ON VIA KWAMAKHANYA SHOPPING CENTRE, TURN RIGHT AT KWA VILAKAZI CORNER RN RIGHT AT T.V. LIQUOR STORE. PROCEED STRAIGHT VIA KAKALASPAN AREA SAME ROUTE TO MADADENI TOWNSHIP.
12.46	FROM NEWCAS		LEFT 34 KIRKLAND STREET AND TURN LEFT TO 31 ALLEN STREET AND TURN R722 AND TURN RIGHT R N5 AND TURN RIGHT TO MAPOI STREET AND LEFT TO

		<b>transport</b> Department: Transport Province of KwaZulu-Natal		GAZETTE LGKZNG23-2019-SEP REGION: ALL		
1)	Application Nur	nber: APP0115015	2)	Gazette Number: LGKZNG23-2019-SEP		
3)	Applicant: NM N ID NO. 6009270 Association: MR		4)	Applicant Address: PO BOX 403 HAMMARSDALE		
5)	Existing Licenc ID NO. 6004045	e Holder: TP SHABALALA 914088	6)	3700 Existing Licence Holder Address: PO BOX 403 HAMMARSDALE 3700		
7)	Type of applicate LICENCE AND C	tion: DECEASED TRANSFER AND NEW OPERATING CONVERSION	8)	Operating Licence Number: 256811		
9) 11)	Vehicle Type: M Region: DURBA		10)	1 X 9-16 (SEATED) + 0 (STANDING)		
12.1	22065K22065K0	0052050 - CHARTER SERVICE				
	FROM MPUMAL	ANGA TAXI RANK TO POINT WITHIN THE PROVINCE OF KZN	ONLY.N	O PICKING UP OR SETTING DOWN OF PASSENGERS EN ROUTE.		
12.2		0052048 - MPUMALANGA TAXI RANK TO DURBAN.	-			
	PASS MARRIAN BEREA ROAD N STREET AND PI	HILL TOLL PLAZA, OR N3, LEFT M13, LEFT OLD MAIN ROAD F ORTH, RIGHT INTO BEREA ROAD, INTO WEST STREET, LEFT NE STREET.	PINETOV	T, TURN RIGHT 74095 STREET, TURN RIGHT P385, TURN RIGHT N3, VN, RIGHT STAPLETON ROAD, LEFT M13, LEFT N3, TURN LEFT INTO RUSSELL STREET AND RANK AT THE INTERSECTION OF RUSSELL		
	ALTERNATIVE F	ROUTE.				
	TURN SMITH ST	OAD NORTH, INTO OLD DUTCH ROAD, INTO ALICE STREET, REET, RIGHT TURN RUSSELL STREET AND PROCEED TO R/ EFT TURN INTO N3, FROM THE N3 DRIVE BACKWARDS ON T	ANK AS	IGHT INTO GREY STREET, BECOMING BROAD STREET, RIGHT ABOVE, RETURN TRIP – FROM RANK AT THE INTERSECTION OF IE ROUTE AS THE FORWARD TRIP.		
12.3	22065K2206R40	0052047 - MPUMALANGA TO WESTMEAD				
	PASS MARIANH	FROM MPUMALANGA TAXI RANK ON MEYIWA MAIN ROAD, TURN LEFT 2011 STREET, TURN RIGHT 74095 STREET, TURN RIGHT P385, TURN RIGHT N3, PASS MARIANHILL TOLL PLAZA, LEFT RICHMOND ROAD, LEFT WESTMEAD ROAD, LEFT ALEXANDER ROAD, RIGHT TRAFFORD ROAD, LEFT RICHMOND ROAD, LEFT SWANFIELD ROAD, LEFT INTO TAXI HOLDING ON COMMERCIAL ROAD AND RETURN BACK ON THE SAME ROUTE TO ALL UNITS WITHIN MPUMALANGA				
12.4	22065P22019O1	0052040 - MPUMALANGA TAXI RANK TO MATATIELE.				
	PIETERMARITZE	M MPUMALANGA TAXI RANK, TURN RIGHT TO MEYIWA ROAL BURG, AND TURN OFF TO R56 UMLAAS ROAD. OND, IXOPO, UMZIMKHULU, KOSTAD TO OFFLOAD MATATIEI				
		OM MATATIELE TAXI RANK, STATION ROAD, MARKET ROAD S ROAD, CAMPERDOWN, CATO RIDGE GEORGEDALE TO MI				
12.5	22065P2202EN1	0052039 - MPUMALANGA TAXI RANK TO ESTCOURT.				
		M MPUMALANGA TAXI RANK, TURN RIGHT TO MEYIWA MAIN ET, ALEXANDRA STREET TO ESTCOURT TAXI RANK.	ROAD, (	GEORGEDALE ROAD, JOIN R103,N3, OFF RAMP ESTCOURT,		
		OM ESTCOURT TAXI RANK – ALEXANDRA STREET – HARDIN NK JOIN R103, TURN RIGHT GEORGEDALE ROAD – MEYIW/		EET TO R103, JOIN N3 DURBAN, MPUMALANGA, INCHANGA, CATO ROAD TO MPUMALANGA TOWNSHIP (ALL SECTIONS AND		
12.6	22065P22065F10	0052033 - MPUMALANGA – CAMPERDOWN.				
		VI MPUMALANGA. 13, P418, CHURCH STREET, VR PLANK SQUARE TO CAMPERI	DOWN T	AXI RANK – ADJACENT TO CAMPERDOWN STATION (KPC 0021).		
	ROUTE: VR PLA	OM CAMPERDOWN TAXI RANK – ADJACENT TO CAMPERDO NK SQUARE, SHEPSTONE, BISHOP, P418, N3, P385 TO MPUN				
12.7	22065P22065P0	0052035 - MPUMALANGA TAXI RANK TO UMLAAS ROAD.				
	P385, TURN LEF	INBOUND: FROM MPUMALANGA TAXI RANK, TURN RIGHT TO MEYIWA MAIN ROAD, TURN LEFT 2011 STREET, TURN RIGHT 74095 STREET, TURN LEFT P385, TURN LEFT R603. ROUTE: GEORGEDALE, CATO RIDGE, CAMPERDOWN DESTINATION UMLAAS ROAD.				
	OUTBOUND: FR	OM UMLAAS ROAD, R603, N3, MPUMALANGA / INCHANGA / C	ATO RII	DGE OFF-RAMP – JOIN R103, TURN RIGHT GEORGEDALE ROAD,		
	MEYIWA MAIN F					
12.8		0052043 - MPUMALANGA TO HAMMERSDALE				
	TURN KELY RO	FROM (ORIGIN): MPUMALANGA TAXI RANK ON MEYIWA MAIN ROAD, TURN LEFT 2011 STREET, TURN RIGHT 74095 STREET, TURN RIGHT P385, RIGHT TURN KELY ROAD, TURN LEFT ANDERSON ROAD ELANGENI INDUSTRIES AND RETURN BACK ON THE SAME ROUTE TO ALL UNITS WITHIN MPUMALANGA (INCLUDING EMALANGENI)				
12.9	22065P22065Q0	0052034 - MPUMALANGA TAXI RANK TO CATO RIDGE AND AI	BBATOI	а. Т		
	FROM MPUMALANGA TAXI RANK – MEYIWA MAIN ROAD, TURN LEFT 2011 STREET, TURN RIGHT 74095 STREET, TURN LEFT P385 BECOMING R103/P1- 3, TURN LEFT P423 / EDDY HAGAN, DRIVE INTO CATO RIDGE ABBATTOIR TAXI RANK AND RETURN BACK ON THE SAME ROUTE.					

		transport Department: Transport Province of KwaZulu-Nata	I	GAZETTE LGKZNG23-2019-SEP REGION: ALL
12.10	22065P22068T10	0052032 - MPUMALANGA - PIETERMAR	TZBURG (VIA CHURCH STREET).	
			MLAAS ROAD) INTERCHANGE, N3, MARKET ROAL OM / RETIEF TAXI TERMINAL (KPC0013).	D INTERCHANGE, N3, BHAMBATHA (GREYTOWN),
		OM BOOM / TAXI TERMINAL (KPC0013) HANGE, N3, P385.	, BOOM STREET, MASUKWANA STREET (EAST), E	ECHO ROAD, ORTHMANN, N3, N3/P338 (UMLAAS
	ALTERNATIVE – INBOUND			
			RE (CAMPERDOWN TAXI RANK KPX0021, VR PLA AD INTERCHANGE, N3, BHAMBATHA (GREYTOW	
	(B) P385, N3, P4 P338 (UMLAAS F		RE (CAMPERDOWN TAXI RANK KPX 0021), VR PL DAD INTERCHANGE, N3, ARMITAGE, CHATTERTC	
	ALTERNATIVE -	OUTBOUND,		
		ET, MASUKWANA (EAST), ECHO, ORTH STONE, BISHOP, P418, N3, P385.	IMANN, N3, N3 / P338 (UMLAAS ROAD) INTERCHA	NGE, P418, CHURCH STREET, VR PLANK
				S IS PERMITTED. THE LOADING OF PASSENGERS
12.11	22065P2206RK0	0052046 - MPUMALANGA TAXI RANK TO	D PINETOWN.	
	N3, LEFT M13, P	ASS EVERTON, MAYTIME STORES, KL	ROAD, TURN LEFT 2011 STREET, TURN RIGHT 74 OOF, LEFT TURN OLD MAIN ROAD, RIGHT ANDEF CK ON THE SAME ROUTE TO ALL UNITS WITHIN	SON ROAD, LEFT TURN STANFIELD LANE,

		<b>transport</b> Department: Transport Province of KwaZulu-Natal		GAZETTE LGKZNG23-2019-SEP REGION: ALL
1)	Application Nun	nber: APP0115188	2)	Gazette Number: LGKZNG23-2019-SEP
3)	Applicant: LK ZI ID NO. 90080357 Association: ES		4)	Applicant Address: PO BOX53245 MTHUNZINI 3867
5)	Existing Licence ID NO. NOT APP	e Holder: NOT APPLICABLE PLICABLE	6)	Existing Licence Holder Address: NOT APPLICABLE
7)	Type of applicat	ion: NEW OPERATING LICENCE	8)	Operating Licence Number: LGKZN0703000671
9) 11)	Vehicle Type: M Region: UTHUN		10)	1 X 9-16 (SEATED) + 0 (STANDING)
12.1	2207YW2207W300050655 - ESIKHAWINI (MPEMBENI) TO RICHARDS BAY DEPART ESIKHAWINI TAXI RANK, TURN RIGHT INTO MTHOMBONI ROAD, CARRY STRAIGHT ACROSS MDLEBE MPUMA ROBOTS ALONG D887 TO MPEMBENI (LEXON TEA ROOM), TURN BACK ALONG D887, STRAIGHT DOWN THE B10 (P106), PAST MADLANKALA, TURN RIGHT INTO R34 (JOHN ROSS PARKWAY), TURN LEFT INTO WEST CENTRAL ARTERIAL, CARRY STRAIGHT TO BULLION BOULEVARD, THEN LEFT INTO TAXI CITY RANK RICHARDSBAY, ALONG THE SAME ROUTE.			
12.2	2207YW2207W300050647 - ESIKHAWINI TO RICHARDSBAY DEPART ESIKHAWINI TAXI RANK, TURN LEFT INTO MTHOMBONI ROAD, RIGHT INTO MDLEBE MPUMA (EAST), INTO MELONI (P106). CARRY STRAIGHT DOWN THE B10 (P106), PAST MADLANKALA, TURN RIGHT INTO R34 (JOHN ROSS PARKWAY), TURN LEFT WEST CENTRAL ARTERIAL CARRY STRAIGHT INTO BULLION BOULEVARD, THEN TURN LEFT INTO TAXI CITY RANK RICHARDSBAY, RETURN ALONG THE SAME ROUTE.			
12.3	DEPART ESIKHA PARKWAY), STR	AIGHT INTO MAIN ROAD, OFF LOADING AT SPEEDY	, TURN LEFT INT	01567, TURN RIGHT INTO N2, LEFT INTO R34 (JOHN ROSS O PRESIDENT SWART AVENUE, OFF LOADING AT CENTRAL PARK, KI RANK EMPANGENI AND RETURN ALONG THE SAME ROUTE.
12.4	TOTAL GARAGE, TURN RIGHT INTO MAXWELL STREET, THEN LEFT INTO LOT 63 TAXI RANK EMPANGENI AND RETURN ALONG THE SAME ROUTE.         2207YW2207W300050648 - ESIKHAWINI TO RICHARDS BAY VIA ALTON         2. DEPART ESIKHAWINI RANK, LEFT INTO MTHOMBONI ROAD, RIGHT INTO MDLEBE MPUMA (EAST), INTO MELONI (P106), CARRY ON STRAIGHT DOWN         THE B10 (P106), PAST MADLANKALA, TURN RIGHT INTO R34 (JOHN ROSS PARKWAY), TURN RIGHT INTO ALUMINA ALLEE, 100 METRES AWAY FROM         THE ROAD, OFF LOADING AT BUS STOP (MARINGIN),         RETURN. STRAIGHT ACROSS ALUMINA ALLEE, OFF LOADING AT AMALGAMATED, ENGINE GARAGE, IKHWEZI DEPORT BELL, SHELL GARAGE, ZCBF, DOLLAR DRIVE, TURN RIGHT AND LEFT INTO BULLION BOULEVARD AND TURN LEFT INTO TAXI RANK RICHARDSBAY, AND RETURN ALONG THE SAME ROUTE.			
12.5	2207YW2207XJ00050650 - ESIKHAWINI TO EMPANGENI RAIL DEPART ESIKHAWINI RANK, TURN LEFT INTO MTHOMBONI ROAD, CARRY STRAIGHT INTO D1567, TURN RIGHT INTO N2 (FREEWAY), TURN LEFT INTO R34 (JOHN ROSS PARKWAY), STRAIGHT INTO TANNER ROAD, OFF LOADING AT KENTUCKY, POST OFFICE, EMRICMOTORS AND TURN LEFT INTO B RANK, OFF LOADING THEN TURN INTO MAIN ROAD, TURN LEFT AND RIGHT GRANTHAM HIGHWAY, BACK INTO R34, TURN RIGHT INTO MAXWELL STREET, THEN LEFT INTO LOT 63 TAXI RANK, TURN RIGHT INTO N2 (NGOYA X ROADS) STRAIGHT TO EMPANGNI CIRCLE, LEFT INTO TANNER ROAD, THEN RIGHT INTO B-RANK, TURN RIGHT INTO TANNER ROAD, TURN LEFT INTO MAXWELL STREET. LEFT INTO LOT 63, TAXI RANK EMPANGENI AND RETURN ALONG THE SAME ROUTE.			
12.6	DEPART ESIKHA STRAIGHT TO M MADLANKAL, TU MOTORS, LEFT	ASONGO X ROADS, TURN LEFT INTO MDLEBE MPU IRN LEFT INTO R34 (JOHN ROSS PARKWAY), TURN I	WAMOLI TEA RO MA, RIGHT INTO LEFT INTO TANN GHT INTO GRAN	OM AND TURN BACK ALONG D537, TURN LEFT INTO D1597, MELONI (P106), CARRY STRAIGHT DOWNTHE B10 (P106), PAST ER ROAD, OFFLOADING AT KENTUCKY, POST OFFICE, EMRIC TAM HIGHWAY, TURN RIGHT INTO MAXWELL STREET, THEN LEFT

		<b>transport</b> Department: Transport Province of KwaZulu-Natal		GAZETTE LGKZNG23-2019-SEP REGION: ALL
1)	Application Nun	nber: APP0115258	2)	Gazette Number: LGKZNG23-2019-SEP
3)	Applicant: DA B ID NO. 52062955 Association: NC	17088	4)	Applicant Address: 6H1 VEZUBUHLE NEWCASTLE 2940
5)	Existing Licence ID NO. NOT APF	• Holder: NOT APPLICABLE 'LICABLE	6)	Existing Licence Holder Address: NOT APPLICABLE
7)	Type of applicat	ion: NEW OPERATING LICENCE	8)	Operating Licence Number: NOTAVAILABLE
9)	Vehicle Type: O	THER	10)	1 X 15 (SEATED) + 0 (STANDING)
11)	Region: UTHUK	ELA		
12.1	6H1 VEZUBUHLE STARTING AT TI STRAIGHT AND RIGHT ON THE 1 TURN RIGHT ON THE 1 TURN RIGHT ON B469 VEZUBUHL DRIVE STRAIGH DRIVE STRAIGH DRIVE STRAIGH RIGHT TO 16JBN RIGHT TO 16JBN RIGHT TO 16JN DRIVE STRAIGH TO NEWCASTLE	DUSE NO.A316 VEZUBUHLE PICK 3 LEARNERS AND DRIN TURN LEFT TO LOCAL STREET DRIVE STRAIGHT TO HOL -JUNCTION TO SECTION B VEZUBUHLE TO HOUSE B404 THE SECOND LOCAL STREET DRIVE STRAIGHT ON HOL E PICK UP 1 LEARNER DRIVE STRAIGHT AND TURN LEFT T TO HOUSE B477 VEZUBUHLE PICK IP 1 LEARNER DRIV T PASS KARBOCHEM PLANT DRIVE STRAIGHT AND TURN T AND TURN RIGHT ON THE ROBOT TO JOIN ALLEN STR 1 HERTZOG AVENUE TO PANORAMA COMBINED SCHOOL ALLEN STREET DRIVE STRAIGHT TURN LEFT TO JOIN ST T AND TURN LEFT TO TUGELA AVENUE DRIVE STRAIGHT	/E STAIGHT JSE A344 VE VEZUBUHL JSE B465 VE T DRIVE STI E STRAIGH N LEFT TO J EET. DRIVE L AND DROF DOMINICS T TO HOPE	D JOIN MAIN ROAD TURN RIGHT TO MAKHUBO STREET DRIVE TO HOUSE A317 VEZUBUHLE PICK UP 3 LEARNERS. DRIVE ZUBUHLE PICK UP 2 LEARNERS. DRIVE STRAIGHT AND TURN E PICK UP 2 LEARNERS DRIVE STRAIGHT DRIVE STRAIGHT AND ZUBUHLE PICK UP 1 LEARNERS AND DRIVE STRAIGHT TO HOUSE VAIGHT TO HOUSE B475 VEZUBUHLE PICK UP 2 LEARNERS AND T AND TURN RIGHT TO JOIN MAIN RURAL ROAD PASS THE BRIGDE OIN P483 ROAD. DRIVE STRAIGHT AND TURN LEFT JOIN N11 STRAIGHT AND TURN LEFT TO KIRKLAND DRIVE STRAIGHT TURN 9 & LEARNERS AT THE GATE TURN BACK DRIVE STRAIGHT TURN STREET DRIVE STRAIGHT AND TURN RIGHT TO JOIN MEMEL ROAD HIGH SCHOOL AND DROP 9 LEARNERS AT THE GATE DRIVE BACK OUTE IN REVERSE PICK UP LEARNERS AT THE SCHOOL GATES

	transport Department: Transport Province of KwaZulu-Natal		GAZETTE LGKZNG23-2019-SEP REGION: ALL	
1)	Application Number: APP0115291	2)	Gazette Number: LGKZNG23-2019-SEP	
3)	Applicant: KW ZWEZWE ID NO. 6911075842080 Association: UMZIMKULU UNCEDO SERVICE TAXI ASSOCIATIO	4)	Applicant Address: IBISI TOWNSHIP ERF251 UMZIMKHULU 3297	
5)	Existing Licence Holder: M N ZWEZWE ID NO. 4605210111086	6)	Existing Licence Holder Address: P.O. BOX 191 UMZIMKULU KWA-ZULU NATAL 3297	
7)	Type of application: NORMAL TRANSFER	8)	Operating Licence Number: LGKZN0503000392	
9)	Vehicle Type: MINIBUS	10)	1 X 15 (SEATED) + 0 (STANDING)	
11)	Region: SISONKE			
12.1	3100LL21009Z10047056 - FROM UMZIMKULU TAXI RANK TURN RIGHT J PROCEED AND PASS RIETVLEI LOCATION PROCEED AND PASS NGQ PROCEED AND JOIN HOPE STREET TURN RIGHT JOIN DOWER STREE	UMARHENI JU	CTION PROCEED AND TURN RIGHT JOIN R56, PASS WIMPY	
12.2	320AIL2206LS10047060 - FROM UMZIMKULU RIVERSIDE TO DESTINAT CREIGHTON AND JOIN R612 TURN RIGHT PROCEED PASS R612 TURN PROCEED AND TURN TO UMLAZI ROAD PROCEED AND JOIN N3 AND OFF AND PROCEED TURN RIGHT TO CROMPTON ROAD,TURN LEFT TO LEFT JOIN WEST STREET TURN LEFT TO DURBAN THEATRE LANE AN NB.THERE ARE DROP - OFFS ALONG THE WAY.	RIGHT PROCI PASS COMPEI O M13 PROCE	EED PASS IXOPO TURN LEFT JOIN R58 PROCEED PASS RICHMOND RDOWN PROCEED AND TURN LEFT TO RICHMOND ROAD DROP- ED TO JOIN N3 PROCEED TURN RIGHT TO BEREA ROAD AND TURN	
12.3	320AIL12059J10047061 - FROM UMZIMKHULU RIVERSIDE TAXI RANK PASS CREIGHTON JOIN R612 TURN LEFT PROCEED DONNYBROOK TURN RIGHT JOIN R617 PASS BULWER PROCEED TURN LEFT JOIN N3 PASS MOOI RIVER PASS TUGELA TOLL PLAZA PROCEED PASS VAN RENEEN, MONTROSE HARRISMITH, WARDEN, VILLIERS PLAZA PROCEED AND PASS GROOTVLEI PROCEED AND PASS DE HOEK TOLL PLAZA HEIDELBERG TURN LEFT TO VOLSOORUS TAXI RANK. THERE ARE DROP-OFFS PROCEED AND JOIN N3 PROCEED AND TURN LEFT JOIN M2 TURN LEFT TO CITY DEEP. THERE ARE DROP-OFFS PROCEED JOIN HARROW ROAD THROUGH COMMISSIONER STREET PROCEED AND TURN RIGHT JOIN RISSIK STREET PROCEED TURN RIGHT JOIN DE VILLIERS STREET, TRUMP STREET TURN RIGHT TO (WEST GATE) SELBY, MARTIN STREET. THERE ARE DROP-OFFS PROCEED AND TURN LEFT JOIN MTEMI PILISO STREET PROCEED AND JOIN BREE STREET. THERE ARE DROP-OFFS PROCEED TURN LEFT JOIN RIGHT JOIN DE VILLIERS STREET TURN LEFT JOIN WANDERERS STREET PROCEED AND TURN LEFT TO JOHANNESBURG PARK CITY RANK.			
12.4	3100LL21007710047955 - FROM UMZIMKULU TO DESTINATION :HARDIN CLYDESDALE PROCEED AND PASS IBISI TOWNSHIP PROCEED AND F RIGHT TO RIETVLEI TAXI RANK AND HOSPITAL THERE ARE DROP-OFF LEFT AT MAGALELA JOIN N2 DROP -OFF AND PICK-UPS PROCEED AN PROCEED AND TURN LEFT JOIN FIELD STREET TO HARDING TAXI RAI	PASS RIETVLE F AND PICK-UF D TURN RIGH	I SECONDARY SENIOR SECONDARY SCHOOL PROCEED AND TURN 'S RETURN BACK AND TURN RIGHT JOIN R56 PROCEED ABND TURN J JOIN MARCHISON STREET AND CROSS MASGRAVE STREET	
12.5	3100LL3100LL00047956 - UMZIMKULU - RIETVLEI			
	3100LL3100LL0004/956 - UMZIMKULU - HIE I VLEI FROM UMZIMKHULU TAXI RANK TURN RIGHT JOIN R56 PROCEED AND PASS CLYDESDALE PASS MABHOLIDI BRANCH AND THERE ARE DROP-OFFS & PICK-UPS PASS STRAL HOEK BRANCH (DROP-OFF & PICK-UPS) PROCEED TO ELUTHUMENI THERE ARE (DROP-OFFS & PICK UPS) PROCESS TO KWAZULU AND SLOVAS (DROP-OFFS & PICK-UPS) PROCESS TO DUZE & S.DAMOYI THERE ARE (DROP-OFFS & PICK-UPS) PROCEED AND CROSS MATUGULU BRIDGE, TO MLOZANA (DROP-OFFS & PICK-UPS) PROCEED AND CROSS IBISI LOCATION TO ESIMPINTSHWENI & ESIHLAHLENI (DROP-OFF & PICK-UPS) PROCEED & CROSS ELUCINGWENI BRIDGE TO KOKSHILL STOP (DROP-OFF & PICKUPS) PROCEED TO KWANKOSI STOP (DROP-OFF & PICKUPS) PROCEED TO KWANKOSI STOP (DROP-OFFS & PICK-UPS) PROCESS & PASS GRAVE YARD TO PHOLAPAKI & MAHOBE BRANCH (DROP-OFFS & PICK-UPS) PROCESS AND PASS KWANOBILA SCHOOL & RIETVLEI J.S.S. PROCEED AND CROSS DONKERHOEK BRIDGE & PASS BRIDGE PASS ERHAWUKA BRANCH TURN RIGHT TAXI RANK AND RETURN ON THE SAME ROUTE.			
12.6	3100L12059J10047959 - FROM:JMZIMKULU TO JOHANNESBURG: FRO RICHMOND PROCEED AND JOIN ALEXANDER ROAD TURN LEFT AND PROCEED JOIN HOWICK ROAD JOIN N3 PROCEED AND PASS HOWICK RENEEN PROCEED AND PASS MENTROSE PROCEED JOIN N5 TURN R TO WARDEN PROCEED AND PASS VILLIERS TOLL PLAZA PROCOED AND THRE ARE DROP-OFFS AND JOIN N3 PROCEED AND TURN LEFT JOIN HARROW ROAD THROUGH COMMISIONER STREET PROCEED AND TU STREET, TRUMPH STREET TURN RIGHT TO (WEST GATE) SELBY, MAF PILISO STREET PROCEED AND JOIN BREE STREET THERE ARE DROP DEVILLIERS STREET TURN LEFT JOIN WANDERERS STREET PROCEE THE SAME ROUTE.	JOIN CHIEF AL (, MOOI RIVER () MOOI RIVER () MOO HAR () MOO HAR () MOO () MOO (	BERT LUTHULI STREET PROCEED JOIN HOWICK ROAD JOIN N3 PROCEED AND PASS TUGELA PLAZA PROCEED AND PASS VAN RISMITH TAXI RANK, THERE ARE DROP-OFFS PROCEED JOIN N3 ELBURG PROCEED AND TURN LEFT TO VOLSRORUS TAXI RANK FT TO CITYDEEP. THERE ARE DROP-OFFS PROCEED JOIN N RISSIK STREET PROCEED TURN RIGHT JOIN DEVILLIERS THERE ARE DROP-OFFS PROCEED AND TURN LEFT JOIN MTEMI IED TURN LEFT JOIN RISSIK STREET PROCEED TURN RIGHT JOIN	
12.7	3100LL8100JS10047961 - FROM:UMZIMKULU TO STANDERTON (SECU) FROM UMZIMKULU TAXI RANK LEFT JOIN R56 PASS IXOPO PROCEED AND JOIN ALEXANDER ROAD TURN LEFT JOIN CHIEF ALBERT STREET PROCEED AND PASS HARRISMITH, WARDEN PROCEED TURN LEFT J R546 PROCEED AND PASS CHARLICLIES PROCEED AND TURN LEFT J (BLUE TAXI RANK) AND RETURN ON THE SAME ROUTE.	AND PASS RIG PROCEED AN DIN R103 PROG JOIN NXIMENI	ND JOIN HOWICK ROAD JOIN N3 PASS HOWICK, MOOI RIVER CEED TURN RIGHT JOIN R34 PASS VREDE STANDERTON AND JOIN STREET PROCEED AND TURN RIGHT TO MBALENTLE TAXI RANK	
12.8	3100LL21009Z10047953 - FROM UMZIMKULU TAXI RANK TURN RIGHT IBIS/ISHIP PROCEED PASS RIETVLEI LOCATION PROCEED AND PASS, PROCEED AND JOIN HOPE STREET PROCEED TURN RIGHT JOIN DOW	NGQUMARHE	NI JUNCTION PROCEED AND TURN RIGHT JOIN R56, PASS WIMPY	
12.9	2100LL11002P10175687 - UMZIMKHHULU TO CARLETONVILLE. FROM UMZIMKHULU TAXI RANK TURN LEFT AND JOIN R56 PASS IXOF WARDEN, TOLL PLAZA PROCEED AND TURN LEFT JOIN R54 PROCEEL TO BEKKESDAL TAXI RANK (DROP OFFS) AND RETURN TO R28 AND R LIBANON MINE PROCEED AND TURN RIGHT JOIN NEW ROAD AND TUF SAME ROUTE.	O AND TURN R	IGHT JOIN R28 PROCEED AND CROSS N12 PROCEED TURN RIGHT PROCEED AND TURN RIGHT AND JOIN N12 PROCEED AND PASS	
12.10	2202D4220B7500175689 - UMZIMKHULU TO SEKALANI.			
	FROM UMZIMKHULU TAXI RANK TURN RIGHT JOIN P416 (R56) PROCEE PROCEED AND PASS RIETVLEI PROCEED AND PASS MAGLELA (MABE JOIN P750 PROCEED LANGEWANGHT OFFICES PROCEED AND PASS I PASS KWAMADLATHU FARM PROCEED AND PASS NCAMBLE LOCATIC SAME ROUTE.NB.THERE ARE PICK UPS AND DROPOFFS ALONG THE	R) PROCEED . KWAFILE LOCA	AND PASS INGELI FOREST MOTEL PROCEED AND TURN RIOGHT ATION PROCEED AND PASS REEDSDALE LOCATION PROCEED AND	

		transport		GAZETTE	
2		Department: Transport <b>Province of KwaZulu-Natal</b>		LGKZNG23-2019-SEP REGION: ALL	
	Annalia atian Nive				
1) 3)	Applicant: HM N ID NO. 61010503		2) 4)	Gazette Number: LGKZNG23-2019-SEP Applicant Address: 2863 CLERMONT ROAD CLERMONT 3602	
5)	Existing Licenc ID NO. 61011560	e Holder: SJT MCHUNU 355089	6)	Existing Licence Holder Address: JOHANNESBURG JOHANNESBURG JOHANNESBURG GAUTENG GAUTENG 2000	
7)	Type of applicat	tion: DECEASED TRANSFER AND NEW OPERATING	8)	Operating Licence Number: LKNKZN0117711	
9) 11)	Vehicle Type: M Region: DURBA		10)	1 X 9-16 (SEATED) + 0 (STANDING)	
12.1	2206PC2206RK0	0048107 - KWADABEKA TO PINETOWN			
	FROM KWADABEKA A TAXI RANK, PASSING KK HOSTEL TURN LEFT INTO NORTH ROAD, TURN LEFT INTO 3RD AVENUE, JOINING DINKELMAN ROAD, TURN RIGHT INTO SHEPSTONE ROAD, TURN RIGHT INTO CROMPTON STREET, TURN RIGHT INTO UNION LANE, TURN LEFT INTO GLENUGIE ROAD JOINING MOODIE STREET, TURN LEFT INTO HILL STREET, INTO HILL STREET TAXI RANK AND RETURN WITH HILL STREET, TURN LEFT INTO MOODI STREET JOIN STREET JOIN GLENUGIE ROAD TURN RIGHT INTO LAUTH STREET, TURN LEFT INTO CROMPTON STREET, TURN LEFT INTO SHEPSTOI ROAD TURN RIGHT INTO DINKELMAN ROAD TURN LEFT INTO NORTH ROAD, AND PROCEED TO KWA-DABEKA "A" TAXI RANK.				
12.2	2206PC21004R0	0048108 - KWADABEKA TO DURBAN			
	JOINING OTTO TURN LEFT INTO INTO LEOPOLD	/OLEK ROAD, JOIN STAPLETON ROAD, JOIN M13, JOIN N3 TU ) WEST STREET, TURN LEFT INTO ALIWAL STREET, TURN LI STREET, TO CITY MARKET, UNIVERSITY AVENUE TURN RIGI LEFT INTO CANNONGATE ROAD ALONG N3 OFF RAMP AND U	JRN RIG EFT INTO HT INTO	DAD, TURN RIGHT INTO 3RD AVENUE JOIN DINKELMAN ROAD, HTI INTO WESTERN FREEWAY, TURN RIGHT INTO GREY STREET PINE STREET, TURN RIGHT INTO RUSSEL STREET, TURN LEFT RANK NO. 231 WARWICK AVENUE AND RETURN WITH WARWICK HE SAME ROUTE IN THE OPPOSITE DIRECTION AND PROCEED TO	
12.3	2206PC2206RK0	0048110 - KWADABEKA TO PINETOWN			
	ROAD, TURN RI JOIN MOODIE S GLENUGIE ROA	GHT INTO SHEPSTONE ROAD, TURN RIGHT CROMPTON STF TREET, TURN RIGHT INTO HILL STREET, INTO HILL TAXI RAN	REET, TU NK AND F MPTON	D NORTH ROAD, TURN RIGHT INTO 3RD AVENUE JOIN DINKELMAN IRN RIGHT INTO UNION LANE, TURN LEFT INTO GLENUGIE ROAD RETURN WITH HILL STREET, TURN LEFT INTO MOODIE STREET JOIN STREET, TURN LEFT INTO SHEPTONE ROAD, TURN RIGHT INTO OCEED TO KWA-DABEKA "D" TAXI RANK.	
12.4	2206PC21004R0	0048111 - KWADABEKA D TO DURBAN			
	ROAD, JOIN OT INTO WEST STR STREET TURN F	TO VOLEK ROAD JOIN STAPLETON ROAD, TURN LEFT TO MI IEET TURN LEFT INTO ALIWAL STREET TURN LEFT INTO PIN RIGHT INTO CITY MARKET UNIVERSITY AVENUE TURN RIGH LEFT INTO CANNONGATE ROAD ALONG N3 OFF RAMP AND U	3 JOIN V E STREE T INTO F	D NORTH ROAD TURN RIGHT INTO 3RD AVENUE JOIN DINKELMAN VESTERN FREE WAY, TURN RIGHT INTO GREY STREET TURN LEFT T, TURN RIGHT INTO RUSSEL STREET TURN LEFT INTO LEOPOLD VANK NO.231 WARWICK AVENUE AND RETURN WITH WARWICK HE SAME ROUTE IN THE OPPOSITE DIRECTION AND PROCEED TO	
12.5	2206PC21004R0	0048112 - KWADABEKA KK HOSTEL TO DURBAN			
	ROAD TURN RIG LEFT INTO ALIW UNIVERSITY AV	GHT INTO M13 JOIN N3 TURN RIGHT INTO WESTERN FREEW/ AY STREET TURN LEFT INTO PINE STREET, TURN RIGHT IN	AY, TUR TO RUS AND RET	ET JOIN DINKELMAN ROAD OTTO VOLEK ROAD JOIN STAPLETON N RIGHT INTO GREY STREET TURN LEFT INTO WEST STREET TURN SEL STREET, TURN LEFT INTO LEOPOLD STREET, TO CITY MARKET URN AND RETURN WITH WARWICK AVENUE TURNING LEFT INTO DING TO KK HOSTEL TAXI RANK.	
12.6	2206PC2206RK0	0048113 - KWADABEKA KK HOSTEL TO PINETOWN			
	RIGHT INTO CROSTREET INTO H	OMPTON STREET TURN RIGHT INTO UNION LANE TURN LEF ILL STREET TAXI RANK AND RETURN WITH HILL STREET TU	T INTO O RN LEFT	IN DINKELMAN ROAD TURN RIGHT INTO SHEPSTONE ROAD TURN SLENUGIE ROAD JOIN MOODIE STREET TURN LEFT INTO HILL INTO MOODIE STREET JOIN GLENUGIE ROAD TURN RIGHT INTO E ROAD TURN RIGHT INTO DUNKELMAN ROAD TURN RIGHT INTO IANK.	
12.7	2206PC2206R40	0048114 - KWADABEKA KK TO WESTMEAD			
	TURN LEFT INTO RICHMOND ROA AND RETURN AN TURN RIGHT INT INTO LAUGHT S JOIN HILLCLIMB WESTMEAD / BA SHEPSTONE RO OLD MAIN ROAL	D CROMPTON STREET TURN RIGHT INTO LAUTH STREET TU AD TURN RIGHT INTO TRAFFORD STREET JOIN GOODWOOD ONG THE SAME ROUTE TO KK TAXI RANK. (11) KK TO WESI TO 12TH STREET JOIN DINKELMAN ROAD TURN RIGHT INTO TREET TURN LEFT INTO GLENUGIE ROAD TURN RIGHT INTO ROAD TO MONZA ROAD TO A DESIGNATED TAXI STOP AND KKERYFROM KK TAXI RANK TURN LEFT INTO NORTH ROAD, DAD TURN RIGHT INTO CROMPTON STREET TURN RIGHT INTO RICHMOND ROAD TURN RIGHT INTO ALEXANDE ROAD, TU	JRN LEF ROAD 1 IMEAD / SHEPS OLD M. OLD M. RETUR TURN R IO LAUG RN LEF1	ET, JOIN DINKELMAN ROAD TURN RIGHT INTO SHEPSTONE ROAD I INTO GLENUGIE ROAD TURN RIGHT INTO OLD MAIN ROAD, URN LEFT INTO MAHOGANY ROAD TO A DESIGNATED TAXI STOP METROFILE FROM KK TAXI RANK TURN LEFT INTO NORTH ROAD IONE ROAD TURN RIGHT INTO CROMPTON STREET TURN RIGHT AIN ROAD RICHMOND ROAD TURN RIGHT INTO TRAFFORD STREET N ALONG THE SAME ROUTE TO KK TAXI RANK. (111) KK TO IGHT INTO STAD AVENUE JOIN DINKELMAN ROAD TURN RIGHT INTO INT ROAD, TURN LEFT INTO GLENUGIE ROAD, TURN RIGHT INTO INTO MALCOM ROAD TURN RIGHT INTO CIRCUIT ROAD TURN AXI STOP AND RETURN ALONG THE SAME ROUTE TO KK TAXI	
12.8	21004R2206RK0	0048118 - CLERMONT TO DURBAN			
	ROAD, TURN RI ALIWAL STREET UNIVERSITY AV	GHT INTO M13 JOIN N3, WESTERN FREE WAY, TURN RIGHT	INTO GF LL STRE .ND RET	ROAD, TURN LEFT INTO OTTO VOLEK ROAD JOIN STAPLETON IEY STREET, TURN LEFT INTO WEST STREET, TURN LEFT INTO ET, TURN LEFT INTO LEOPOLD STREET, JOIN MARKET STREET, JRN WITH WARWICK AVENUE, TURN LEFT INTO CANNONGATE	

		transport	GAZETTE
Q		Department:	LGKZNG23-2019-SEP
		Transport	REGION: ALL
	Manufang Suffi	Province of KwaZulu-Natal	healon. All
12.9	21004R2206RK0	0048119 - CLERMONT TO PINETOWN	
			ROAD JOIN POSSELT ROAD JOIN SHEPSTONE ROAD, TURN RIGHT INTO CROMPTON ENUGIE ROAD JOIN MOODIE STREET, TURN RIGHT INTO HILL STREET INTO HILL STREET
	RETURN		
			LENUGIE ROAD, TURN RIGHT INTO LAUTH STREET, TURN LEFT INTO CROMPTON ROAD JOIN CLERMONT ROAD TURN RIGHT INTO NORTH ROAD TO CLERMONT TAXI
12.10	21004R2206P90	0048120 - CLERMONT TO WESTMEAD	
	TURN RIGHT IN TRAFFORD ROA	TO LAUGHT STREET, TURN LEFT INTO GLENU	DIN POSSELT ROAD JOIN SHEPSTONE ROAD, TURN RIGHT INTO CROMPTON STREET, GIE ROAD, TURN LEFT INTO OLD MAIN ROAD, JOIN RICHMOND ROAD, TURN RIGHT INTO WAHOGANY ROAD A TO A DESIGNATED TAXI STOP AND RETURN ALONG THE SAME
	STREET, TURN	RIGHT INTO LAUTH STREET, TURN LEFT INTO	ROAD JOIN POSSELT ROAD JOIN SHEPSTONE ROAD, TURN RIGHT INTO CROMPTON GLENUGIE ROAD, TURN RIGHT INTO OLD MAIN ROAD JOIN RICHMOND ROAD, TURN ZA TO A DESIGNATED TAXI STOP AND RETURN TO CLERMONT TAXI RANK ALONG THE
	TURN RIGHT IN ALEXANDER RO	TO LAUTH STREET, TURN LEFT INTO GLENUGI	ROAD JOIN POSSELT ROAD SHEPSTONE ROAD, TURN RIGHT INTO CROMPTON STREET, E ROAD TURN RIGHT INTO OLD MAIN ROAD JOIN RICHMOND ROAD, TURN RIGHT INTO GHT INTO CIRCUIT ROAD, TURN RIGHT INTO CLARK ROAD, TURN LEFT INTO ALEXANDER E SAME ROUTE TO CLERMONT TAXI RANK.
12.11	GENERAL CONII 1).PASSENGER: 2) ON THE INBO AVENUE TAXI R 3) ON THE TRIP 4) ENTRY OR R. MUST BE SUPP 5) WITHOUT HA ACT 2000, THE I 6) AT RANKS, W RANK, EXCESS 7)RANK PERMIT AND CITIES ANII 8) THE ALLOCA' FAITH AND THA DUE TO IT HAVII SUCH INSTANC	UND TRIP TO DURBAN, NO PASSENGERS MAY ANK NO.231 TO MOLWENI WYEBANK, NO PASSENGERS MAY ANKING ON PRIVATE PROPERTY IS NOT PERM LIED TO THE BOARD. VING ENTERED INTO AN AGREEMENT WITH OT PICKING UP OR SETTING OF PASSENGERS ON HETHER ON-STREET OR OFF-STREET, ONLY T VEHICLES MUST HOLD ELSEWHERE. 'S OR LETTERS OF AUTHORITY MUST BE PROI D IN PARTICULAR INTER-PROVINCIAL DESTINA TION OF ANY ROUTE OR PORTION OF ROUTE I T SUCH ROUTE WILL BE INVALID SHOULD IT T NG BEEN APPROVED BASED ON INCORRECT ( E THE OPERATING LICENCE MUST BE RETURN	ITTED WITHOUT THE WRITTEN PERMISSION OF THE LANDLORD, A COPY OF WHICH THER OPERATORS ON A COMMON ROUTE, AS CONTEMPLATED BY SECTION 88(2) OF SUCH AGREEMENT MUST BE SUPPLIED TO THE BOARD. "HE TAXIS THAT CAN BE ACCOMADATED IN THE DEMARCATED AREA MAY OCCUPY THE DUCED IN RESPECT OF ALL RANKS IN MUNICIPAL AREAS, IN PARTICULAR MAJOR TOWNS TIONS. IS SUBJECT TO THE CONDITION THAT IT HAS BEEN APPROVED AND ALLOCATED IN GOOJ RANSPIRE THAT THE ROUTE OR PORTION THERE OF WILL, OR HAS CAUSED CONFLICT OR FALSE INFORMATION SUPPLIED TO THE BOARD OR SA RESULT OF AN ERROR IN
12.12		0050252 - DURBAN TO PINETOWN	
			, JOIN N3, TO JOIN M13 TO JOIN UNDERWOOD ROAD TURN INTO CAVERSHAME TURN ND INTO HILL STREET TAXI RANK AND RETURN ALONG THE SAME ROUTE IN REVERSE
2.13	2206LS2206P90	0050254 - DURBAN TO WESTVILLE PRISON	
	RAMP TO SPINE	E ROAD ALONG SPINE ROAD, RIGHT INTO SPIN IE ROAD, TURN TO N3, JOIN WESTERN FREE W	UE, LEFT INTO CANNONGATE ROAD, INTO WESTERN FREEWAY (N3) LEFT INTO OFF- E ROAD EXT. LEADING TO THE WESTVILLE PRISON, FROM WESTVILLE PRISON TURN IAY, TURN RIGHT TO MARKET STREET, UNIVERSITY AVENUE TURN RIGHT TO RANK

		<b>transport</b> Department: Transport Province of KwaZulu-Natal		GAZETTE LGKZNG23-2019-SEP REGION: ALL
1)	Application Nun	nber: APP0115325	2)	Gazette Number: LGKZNG23-2019-SEP
3)	Applicant:  MA ID NO. 1950/038 Association: NC		4)	Applicant Address: P.O. BOX105 STANGER 4450
5)	Existing Licence ID NO. NOT APF	e Holder: NOT APPLICABLE LICABLE	6)	Existing Licence Holder Address: NOT APPLICABLE
7)	Type of applicat	ion: NEW OPERATING LICENCE	8)	Operating Licence Number: NOTAVAILABLE
9)	Vehicle Type: O	THER	10)	1 X 63 (SEATED) + 0 (STANDING)
11)	Region: DURBA	N WEST		
12.1	KZPRERC279608 RETURN.	50 - FROM ERF 969, 10 BAUHINIA TO PRE ARRANGI	ED PICK UP POIN	TS WITHIN THE PROVINCE OF KWAZULU NATAL DIRECT AND

	transport Department: Transport Province of KwaZulu-Natal		GAZETTE LGKZNG23-2019-SEP REGION: ALL	
4)	Application Number: APP0115336	0)	Gazette Number: LGKZNG23-2019-SEP	
1)		2)	Applicant Address:	
3)	Applicant: EB MIYA ID NO. 6607175691084 Association: CATOR-MANOR TAXI ASSOCIATION	4)	Q1224 UMLAZI TOWNSHIP P.O. UMLAZI 4031	
5)	Existing Licence Holder: NOT APPLICABLE ID NO. NOT APPLICABLE	6)	Existing Licence Holder Address: NOT APPLICABLE	
7)	Type of application: NEW OPERATING LICENCE	8)	Operating Licence Number: LGKZN1303000228	
9)	Vehicle Type: MINIBUS TAXI	10)	1 X 9-16 (SEATED) + 0 (STANDING)	
11)	Region: DURBAN CENTRAL			
12.1	21004R21004R00047783 - DURBAN METRO TO DURBAN METRO			
	INWARD JOURNEY			
	FROM RANK NO.70 (DUNBAR ROAD) CATO MANOR TO DURBAN (CAN	ONGATE SOUT	H TAXI RANK)	
	FROM RANK NO.70 ON DUNBAR ROAD, ALONG DUNBAR ROAD, RIGHT INTO WIGGINS ROAD, LEFT INTO BELLAIR ROAD, RIGHT INTO JAN SMUTS HIGHWAY, LEFT INTO BRICKFIELD ROAD, LEFT INTO RANDLES ROAD, LEFT INTO AN ON-RAMP TO THE WESTERN FREEWAY, (N3), ALONG THE N3, LEFT INTO AN OFF-RAMP TO BEREA ROAD NORTH, ALONG BEREA ROAD NORTH, INTO OLD DUTCH ROAD, RIGHT INTO ROAD, RIGHT INTO LEOPOLD STREET, INTO CANONGATE ROAD AND PROCEED TO THE END POINT AT CANONGATE SOUTH TAXI RANK.			
	RETURN JOURNEY FROM CANONGATE ROAD SOUTH TAXI RANK (DURBAN) TO STARTING POINT: RANK NO:70 (DURBAR ROAD) CATO MANOR.			
	INTO CANONGATE ROAD, INTO WESTERN FREEWAY (N3), WESTBOUND, LEFT INTO AN OFF-RAMP TO BRICKFIELD ROAD, LEFT INTO BRICKFIELD ROAD, RIGHT INTO JAN SMUTS HIGHWAY, LEFT INTO BELLAIR ROAD, RIGHT INTO WIGGINS ROAD, LEFT INTO DUNBAR ROAD, ALONG DUNBAR ROAD AND PROCEED TO RANK NO:70 ON DUNBAR ROAD.			
	RETURN JOURNEY FROM VICTORIA STREET TAXI STOP TO STARTING POINT: RANK NO:	70 (DUNBAR RO	DAD) CATO MANOR.	
	FROM PICK UP POINT ON VICTORIA STREET, RIGHT INTO QUEEN ST CANONGATE ROAD, INTO THE WESTERN FREEWAY (N3) WESTBOUN RIGHT INTO JAN SMUTS HIGHWAY, LEFT INTO BELLAIR ROAD, RIGHT PROCEED TO RANK NO:70 ON DUNBAR ROAD.	D, LEFT INTO A	N OFF-RAMP TO BRICKFIELD ROAD, LEFT INTO BRICKFIELD ROAD,	
12.2	239GUT20018400047779 - PUTNEY PLACE (ENSIMBINI) TO DURBAN TA	XI RANK		
	ENSIMBINI (PUTNEY PLACE) TO DURBAN (VICTORIA STREET TAXI ST	OP).		
	INTO BOROUGH ROAD, LEFT INTO DUNBAR ROAD, RIGHT INTO WIGG INTO BRICKFIELD ROAD, LEFT INTO RANDLES ROAD, LEFT INTO AN INTO AN OFF-RAMP TO BEREA ROAD NORTH, RIGHT INTO BOTANIC (	FROM THE STARTING POINT AT THE INTERSECTION OF NUBIAN AVENUE AND PUTNEY PLACE/STAFFORD CRESCENT, ALONG NUBIAN AVENUE, LEFT INTO BOROUGH ROAD, LEFT INTO DUNBAR ROAD, RIGHT INTO WIGGINS ROAD, LEFT INTO BELLAIR ROAD, RIGHT INTO JAN SMUTS HIGHWAY LEFT INTO BRICKFIELD ROAD, LEFT INTO ANDLES ROAD, LEFT INTO AN ON-RAMP TO THE WESTERN FREEWAY (NS)EASTBOUND, ALONG THE NS, LEFT INTO AN OFF-RAMP TO BEREA ROAD NORTH, RIGHT INTO BOTANIC GARDENS ROAD, LEFT INTO BEREA ROAD SOUTH, INTO BEREA ROAD INTO WEST STREET, LEFT INTO FIELD STREET, LEFT INTO QUEENS STREET, RIGHT INTO VICTORIA STREET TO THE END POINT OF VICTORIA STREET OPPOSITE		
	ALTERNATIVE			
	FROM THE STARTING POINT AT THE INTERSECTION OF NUBIAN AVENUE AND PUTNEY PLACE/STAFFORD CRESCENT, ALONG NUBIAN AVENUE, RIGHT INTO BOROUGH ROAD, RIGHT INTO DUNBAR ROAD, LEFT INTO BOOTH ROAD, INTO FRANCOIS ROAD, LEFT INTO UMBILO ROAD (RIGHT INTO BEREA ROAD INTO WEST STREET OR INTO GALE STREET, RIGHT INTO MOORE ROAD, LEFT INTO WARWICK AVENUE (ALONG WARWICK AVENUE, LEFT INTO CANONGATE ROAD AND PROCEED TO CANONGATE SOUTH TAXI RANK) OR RIGHT INTO WEST STREET) LEFT INTO FIELD STREET, LEFT INTO QUEEN STREET, RIGHT INTO VICTORIA STREET TO THE END POINT ON VICTORIA STREET OPPOSITE SOLDIER'S WAY BUS RANK. INWARD JOURNEY - FROM ENSIMBINI (PUTNEY PLACE) TO DURBAN (CANONGATE SOUTH TAXI RANK) FROM THE STARTING POINT AT THE INTERSECTION OF NUBIAN AVENUE AND PUTNEY PLACE/STAFFORD CRESCENT, ALONG NUBIAN AVENUE, LEFT INTO BOROUGH ROAD, LEFT INTO DUNBAR ROAD, RIGHT INTO WIGGINS ROAD, LEFT INTO AN ON-RAMP TO THE WESTERN FREEWAY(N3), EASTBOUND, ALONG THE N3, LEFT INTO AN OFF-RAMP TO BEREA ROAD NORTH, INTO OLD DUTCH ROAD, RIGHT INTO MARKET ROAD, RIGHT INTO LEOPOLD STREET, INTO CANONGATE ROAD AND PROCEED TO THE END POINT AT CANONGATE ROAD SOUTH TAXI RANK.			
	RESTRICTED FROM PICKING UP ALONG BEREA ROAD SOUTH AND W	EST STREET.		
	RETURN			
	FROM CANONGATE SOUTH TAXI RANK (DURBAN) TO: ENSIMBINI (PU' WESTBOUND LEFT INTO AN OFF-RAMP TO BRICKFIELD ROAD, LEFT I ROAD, RIGHT INTO WIGGINS ROAD, LEFT INTO DUNBAR ROAD, RIGH END POINT AT THE INTERSECTION OF NUBIAN AVENUE AND PUTNEN RETURN JOURNEY - FROM VICTORIA STREET TAXI STOP TO STARTIM	NTO BRIČKFIE T INTO BOROU / PLACE AND S	LD ROAD, RIGHT INTO JAN SMUTS HIGHWAY, LEFT INTO BELLAIR IGH ROAD, RIGHT INTO NUBIAN AVENUE AND PROCEED TO THE ITAFFORD CRESCENT.	

		<b>transport</b> Department: Transport Province of KwaZulu-Natal		GAZETTE LGKZNG23-2019-SEP REGION: ALL
1)	Application Nur	nber: APP0115340	2)	Gazette Number: LGKZNG23-2019-SEP
3)	Applicant: AJ DI ID NO. 59121805 Association: NC	564081	4)	Applicant Address: B1999 MASAKHANE RD CHAPPEIS SECTION SUNDUMBILI 4491
5)	Existing Licence ID NO. NOT APP	B Holder: NOT APPLICABLE PLICABLE	6)	Existing Licence Holder Address: NOT APPLICABLE
7)	Type of applicat	ion: NEW OPERATING LICENCE	8)	Operating Licence Number: NOTAVAILABLE
9)	Vehicle Type: O	THER	10)	1 X 0 (SEATED)
11)	Region: ILEMBE			
12.1	12.1 KZPRERC2796344 - SCHOLARS AND THEIR PERSONAL EFFECTS: BI999 MASAKHANE ROAD TO MANGETHE PRIMARY SCHOOL FROM 06H00 AM HOME BI999 MASAKHANE ROAD (CHAPPIES), TURN LEFT INTO NILALONHLE ROAD, TURN INTO HAPPY VALLEY ROAL SIGN STOP, PICKUP AND TURN LEFT INTO MASAKHANE ROAD, LEFT INTO NIKANAYNE ROAD, PICKUP AND TURN RIGHT INTO KHUTT TURN RIGHT INTO NTANDE ROAD, PICKUP AND TURN LEFT INTO MASAKHANE ROAD AND TURN RIGHT INTO INEMBE ROAD PICKUP, P TURN LEFT INTO NANDARE ROAD, PICK UP AT SONDONI GARAGE AND TURN RIGHT INTO PA99, PROCEED AND TURN RIGHT INTO F AND TURN LEFT INTO ANDERSON ROAD, DROP OFF NEXT TO POST BOXES, PROCEED AND TURN LEFT INTO MENDARE ROAD, DICKUP, P GIGI CENTRE AND TURN RIGHT INTO ROAD 86, PROCEED AND TURN RIGHT INTO PA99, PROCEED AND TURN RIGHT INTO INEMBE ROAD, PICKUP STOP, PROCEED TURN RIGHT INTO ROAD 86, PROCEED AND TURN RIGHT INTO MADA, PICKUP PROCEED AND PICKUP GIGI CENTRE AND TURN RIGHT INTO ROAD 86, PROCEED AND TURN RIGHT INTO MADA, PICKUP PROCEED AND PICKUP STOP, PROCEED TURN RIGHT INTO ROAD 86, PROCEED AND TURN RIGHT INTO MADA, PICKUP PROCEED AND PICKUP STOP, PROCEED TURN RIGHT INTO ROAD 86, PROCEED AND TURN RIGHT INTO MADA, PICKUP PROCEED AND PICKUP STOP, PROCEED TURN RIGHT INTO ROAD 86, PROCEED AND TURN RIGHT INTO NADA, PICKUP PROCEED AND PICKUP STOP, PROCEED AND TURN LEFT INTO ANDERSON ROAD, LEFT INTO RIGHT INTO INEMBE ROAD, PICKUP ALONG THE SAME ROUTE. PICKUP SCHOLARS FROM B1999 MASAKHANE ROAD, TURN RIGHT INTO INEMBE ROAD, LEFT INTO NKONJ/ PICKUP AT SONDONI GARAGE, TURN RIGHT INTO P459, PROCEED AND TURN LEFT INTO RIBE ROAD, LEFT INTO NKONJ/ PICKUP AT SONDONI GARAGE, TURN RIGHT INTO P459, PROCEED AND WAIT FOR THE BACKWARD TRIP. FROM 14:00PM MANGETHE PRIMARY, TURN RIGHT INTO RL02, PROCEED AND TURN RIGHT INTO P459 LEFT INTO NKONJANE ROAD, D SONDONI GARAGE, PROCEED DROP OFF AT GCALEKA CENTRE AND TURN LEFT INTO RADA, PROCEED AND PROCEED AND PROCEED AND ROAD, DROP OFF AT GIGI C INTO ROAD 86, PROCEED TURN LEFT INTO RIDAD, DROP OFF PROCEED ACROSS INEMBE ROAD, INTO MASAKHANE ROAD, INTO ROAD 86		YNE ROAD, PICKUP AND TURN RIGHT INTO KHUTHALA ROAD AND D AND TURN RIGHT INTO INEMBE ROAD PICKUP, PROCEED AND TI INTO P459, PROCEED AND TURN RIGHT INTO R1-02, PROCEED ED AND TURN LEFT INTO GREIG ROAD AND DROP OFF AT RE PICKUP AND TURN LEFT INTO INEMBE ROAD, PICKUP NEXT TO UMBANANI ROAD, PICKUP PROCEED AND PICKUP AT PASSAGE DAD, PICKUP AT SONDONI GARAGE AND TURN RIGHT INTO P459, REIG ROAD, DROP OFF AT MANDENI ACADEMY AND RETURN BACK RN RIGHT INTO INEMBE ROAD, LEFT INTO NKONJANE ROAD, INTO R102, PROCEED AND TURN LEFT TOWARDS MANGETHE DI THE BACKWARD TRIP. I RIGHT INTO P459 LEFT INTO NKONJANE ROAD, DROP OFFAT TO INEMBE ROAD, PROCEED DROP OFFAT GIC ICNTRE, RIGHT D ACROSS INEMBE ROAD, INTO MASAKHANE ROAD, DROP OFF	

2		<b>transport</b> Department: Transport Province of KwaZulu-Natal		GAZETTE LGKZNG23-2019-SEP REGION: ALL	
I)	Application Nun	nber: APP0115394	2)	Gazette Number: LGKZNG23-2019-SEP	-
3)	Applicant: T MA ID NO. 50021202	DONDA	4)	Applicant Address: PO BOX 132 IXOPO KWAZULU NATAL KWA-ZULU NATAL 4560	
5)	Existing Licence ID NO. NOT APP	e Holder: NOT APPLICABLE PLICABLE	6)	Existing Licence Holder Address: NOT APPLICABLE	
7)	Type of applicat	tion: NEW OPERATING LICENCE	8)	Operating Licence Number: LKNKZN0126454	
, )) ∣1)	Vehicle Type: M Region: SISON		10)	1 X 9-16 (SEATED) + 0 (STANDING)	
2.1		0051090 - IXOPO TO PIETERMARITZBURG			
	FROM IXOPO RA RICHMOND, THO TURN RIGHT INT TAXI RANK AND	ANK, TURN RIGHT INTO P312 ROAD, TURN TO DRNVILLE INTO ALEXANDER ROAD, PIETERMA TO LANGALIBALELE (LONGMARKET) STREET, RETURN TO IXOPO USING THE SAME ROUTE	ARITZBURG TURN LEF TURN LEFT INTO BOS	6) CROSSING UMKOMAAS RIVER BRIDGE; PASS OUTSIDE FT DURBAN ROAD - CHIEF ALBERT LUTHULI (COMMERCIAL) ST SHOFF STREET, INTO PROFESSOR NYEMBEZI (SYMMONDS) CI	
12.2	FROM IXOPO TA			DONNYBROOK VILLAGE TO BLAZIUS STORE, WITH PICKING &	
2.3		PASSENGERS AND RETURN TO IXOPO TAXI R/ 0051092 - IXOPO TO HIGHELATS	ANK USING THE SAME	ROUTE.	
2.0	FROM IXOPO TA	AXI RANK TURN RIGHT INTO P312 ROAD, AFTE	R 2KM TURN RIGHT IN D DROPPING OFF OF	NTO P 22-2 ROAD TO HIGHFLATS AND ABOUT 25KM FROM IXO PASSENGERS ALONG THE ROUTE. RETURN TO IXOPO USING	)PO 3 The
2.4		0051093 - IXOPO TO UMZIMKULU			
	FROM IXOPO TAXI RANK TURN THE LEFT INTO P312 ROAD AFTER 2KM TURN INTO P408 ROAD AND TURN RIGHT INTO P5–1 ROAD AND PROCEED AND TUN LEFT INTO UMZIMKULU TAXI RANK. PICKING AND DROPPING OF PASSENGERS ALONG THE ROUTE. RETURN ROUTE TO IXOPO USING THE SAME ROUTE				
2.5	22069U22069U0	0051094 - IXOPO TO EMASAMINI			
	ROAD P507 INTO		E OR D232 GOYINTAB	D ABOUT 25KM TURN RIGHT INTO P114 ROAD OR ALTERNATI A KRALL EMASAMINI. PICKING AND DROPPING PASSENGERS	
2.6	22069U22069U0	0051095 - IXOPO TO HLANGANANI			
		XI RANK TURN RIGHT INTO P312 ROAD AFTEI		TO P23–1 ROAD AND ALTERNATIVE ROAD TO THE ROUTE. RETURN ROUTE TO IXOPO USING THE SAME ROL	
2.7		0051096 - IXOPO TO LUFAFA	ABBEINGENB ALONG T		51L.
				INTO D64 ROAD AND ALTERNATIVE ROAD INTO LUFAFA A339 IE ROUTE. RETURN TO IXOPO IS THE SAME ROUTE.	94,
2.8	22069U22069U0	0051097 - IXOPO TO MADZIKANE			
	P122 ROAD AND PASSENGERS),	6KM INTO P46 ROAD TO P8-3 ROAD TURN LE	FT FROM P89 ROAD IN	O P231 ROAD ABOUT 30KM ON THE P231 ROAD TURN LEFT IN NTO CREIGHTON VILLAGE (PICKING AND DROPPING OF G AND DROPPING PASSNGERS ALONG THE ROUTE. RETURN '	
2.9	22069U22069U0	0051098 - IXOPO TO MAHEHLE			_
	ROAD AFTER AF		AD 3KM TURN RIGHT I	TO P23?1 ROADAMD AFTER ABOUT 30KM TURN LEFT INTO P12 INTO D724 ROAD TO MAHEHLE. PICKING ND DROPPING OF	22
2.10	22069U22069U0	0051099 - IXOPO TO EMAZABEKWENI			
	ROAD ABOUT 8			I RIGHT INTO P222 ROAD ABOUT 20KM TURN RIGHT INTO P112 NG AND DROPPING PASSENGERS ALONG THE ROUTE. RETUR	
2.11	22069U22069U0	0051100 - IXOPO TO NOKWEJA			
	10KM AND TURN		0KM AND TURN LEFT I	UT 3KM TO THE P5 ROAD TURN RIGHT AND PROCEED ABOUT INTO D310 AND D309 ROAD TO NOKWEJA. PICKING AND DROP	
2.12	FROM IXOPO TA			CROSSING UMKOMAAS RIVER BRIDGE INTO RICHMOND AND AND DROPPING PASSENGERS ALONG THE ROUTE. RETURN	
2.12		HEPTONE STREET AND NELSON STREET TAX HE SAME ROUTE.	TRANKS. NO PICKING	AND BHOLT INGT ASSENCE TO ALONG THE HOUTE. HETOTIN	





REGION: ALL

12.14 22069U2206LS10051133 - IXOPO TAXI RANK TO DURBAN.

FROM IXOPO RANK, TURN RIGHT INTO P312 ROAD, TURN TO LEFT P5-2 ROAD (R 56) CROSSING UMKOMAAS RIVER BRIDGE; PASS RICHMOND, THORNVILLE INTO DURBAN ROAD, INTO N3, PASS TOLLGATE, INTO OLD DUTCH ROAD, LEFT INTO MARKET STREET, PASS BEREA RAILWAY STATION, LEFT INTO WEST STREET, LEFT INTO BROOK STREET RANK 68B. OFFLOAD LOAD AND RETURN ALONG FORWARD ROUTE IN REVERSE.

	Dep Trar	ansport artment: isport vince of KwaZulu-Natal		GAZETTE LGKZNG23-2019-SEP REGION: ALL	
1)	Application Number: A	APP0115424	2)	Gazette Number: LGKZNG23-2019-SEP	
3)	Applicant: BA CELE ID NO. 7012035766086 Association: MANDINI	-SUNDUMBILI AND TUGELA TAXI O.A	4)	Applicant Address: MASOMONCO AREA MANDENI 4490	
5)	Existing Licence Hold ID NO. NOT APPLICAB		6)	Existing Licence Holder Address: NOT APPLICABLE	
7)	Type of application: N	EW OPERATING LICENCE	8)	Operating Licence Number: LGKZN0903000015	
9)	Vehicle Type: MINIBUS	S ΤΑΧΙ	, 10)	1 X 9-16 (SEATED) + 0 (STANDING)	
11)	Region: ILEMBE		-		
12.1	2206WA2206W90004751	7 - MANDINI TAXI RANK TO NONGOMA			
	FROM MANDINI TAXI RANK USE THE OUTWARDS ROUTES AS STATED IN ROUTE 2 ABOVE THEN ALONG R66 BECOMING KING DINIZULU HIGHWAY IN ULUNDI WHICH CHANGES BACK TO R66 AFTER PASSING ULUNDI, THEN IN NONGOMA STILL ALONG THE SAME ROUTE TURN LEFT INTO NONGOMA TAXI RANK.				
	REVERSE ROUTE.				
	FROM NONGOMA TAXI	RANK TURN RIGHT INTO R66 THEN PROCEED STRA	IGHT TO	THE STARTING POINT USING THE SAME FORWARD ROUTE.	
12.2	2206WA2202H11004751	8 - MANDINI TO EMPANGENI			
	FROM MANDINI TAXI RANK EITHER DRIVE ALONG ROAD NO.P459 THEN JOIN ROAD NO.258 TOWARDS R102 NORTHWARDS OR DRIVE ALONG ROAD NO.P459 BECOMING WHITE STREET AT ISITHEBE AND PROCEED ALONG AS DETAILED ABOVE IN ROUTE 2 TOWARDS R102,AT EMPANGENI R102 BECOMES GRANTHAM HIGHWAY THEN TURN RIGHT TOWARDS FOURTH AVENUE CIRCLE THEN LEFT AND DRIVE ALONG TANNER ROAD THEN RIGHT INTO A DRIVE-WAY WHICH LEADS TO EMPANGENI TAXI RANK A AND FINALLY LEFT INTO A LONG DISTANCE TAXI RANK.				
	REVERSE ROUTE.				
		(I RANK JOIN TANNER ROAD THEN TURN LEFT AND ROUTE TO DRIVE BACK TO THE STARTING POINT.	DRIVE IN	TO FOURTH AVENUE CIRCLE AND PROCEED ALONG R102, USE	
12.3	2206WA1205GJ1004752	3 - MANDINI TO STANGER			
	BLYTHEDALE BEACH IN RANK. RETURN USING	N STANGER TURN RIGHT INTO LINK STREET AND RI THE SAME ROUTE		TE 1 ABOVE THEN AT AN INTERSECTION OF R102 AND AIN JOINING BALCOMB STREET THEN LEFT INTO STANGER TAXI	
12.4	2206WA2206LS10047529 - MANDINI TAXI RANK TO DURBAN TAXI RANK FROM MANDINI TAXI RANK PROCEED ALONG AN OUTWARD ROAD FROM THE RANK THEN TURN RIGHT INTO ROAD NO.P459, DRIVE ALONG THEN TURN LEFT INTO ROAD NO.258 THEN PROCEED ONTO AN ON RAMP TO R102, TURN LEFT SOUTHWARDS ALONG R102.AT STANGER TURN LEFT INTO BLYTHEDALE BEACH DRIVE ALONG R74 AND THEN JOIN INTO N2 FREEWAY. PROCEED ALONG N2 FREEWAY AND TURN LEFT AT UMHLANGA INTO M4 LEFT INTO M4, THEN PROCEED TOWARDS THE CITY CENTRE ALONG M4 AND TURN RIGHT INTO M17W ARGYLE ROAD THEN LEFT INTO R102 UMGEN ROAD. PROCEED ALONG AND TURN RIGHT INTO LEOPOLD STREET THEN LEFT MARKET ROAD AND THEN JOIN WILLIAMS ROAD. TURN RIGHT INTO SMITH STREET THEN RIGHT INTO WARWICK AVENUE. RIGHT INTO ALICE STREET AND THEN LEFT INTO ALBERT STREET AND PARK ON THE RIGHT INTO THE TEACHER'S CENTRE TAXI RANK.				
	ALTERNATIVE ROUTE FROM MANDINI TAXI RANK PROCEED AS STATED ABOVE IN ROUTE 1.ALONG ROAD NO.258 TURN RIGHT INTO N2 FREEWAY DRIVE ALONG AND AT E CLOETE JUNCTION TURN LEFT INTO N3 TOWARDS EAST THEN JOIN OLD DUTCH ROAD BECOMING ALICE STREET THEN RIGHT INTO MARKET ROAD PROCEED ALONG AND DROP OFF PASSENGERS AT BEREA STATION THEN PROCEED ALONG WILLIAMS ROAD AND TURN RIGHT INTO SMIT STREET AND PROCEED AS STATED ABOVE TO THE FINAL DESTINATION.				
	PROCEED STRAIGHT IN	RETURN ROUTE FROM TEACHER'S CENTRE TAXI RANK EITHER RIGHT INTO UMGENI ROAD TURN RIGHT INTO LEOPOLD STREET AND JOIN CANONGATE ROAD THEN PROCEED STRAIGHT INTO N3 FREEWAY AND DRIVE BACKWARDS USING THE SAME FORWARD ROUTE AS STATED ABOVE OR DRIVE ALONG UMGEN ROAD THEN PROCEED AS STATED IN THE FORWARD ROUTE ABOVE.			
12.5	FROM MANDINI TAXI RA	67 - MANDINI TAXI RANK TO MELMOTH TAXI RANK ANK USE THE OUTWARD ROUTES AS STATED IN RO NTO VICTORIA STREET AND THEN TURN LEFT INTO		30VE THEN ALONG R66/ R34 MELMOTH BECOMING PIET RETIEF H TAXI RANK.	
	BACKWARDS TO THE S	TARTING POINT USING THE SAME FORWARD ROUT		PIET RETIEF STREET BECOMING R66 PROCEED ALONG	
12.6	FROM MANDINI TAXI RA	- MANDINI TAXI RANK TO ULUNDI TAXI RANK ANK USE THE OUTWARD ROUTES AS STATED IN RO GHWAY IN ULUNDI TURN RIGHT INTO PRINCESS MA		30VE THEN ALONG R66/ R34 BECOMING R66 WHICH CHANGES TREET THEN LEFT INTO ULUNDI TAXI RANK.	
		NK TURN RIGHT INTO PRINCESS MAGOGO STREET HE SAME FORWARD ROUTE.	THEN LE	FT INTO KING DINIZULU HIGHWAY BECOMING R66 THEN DRIVE	

		transport Department: Transport Province of KwaZulu-Natal	GAZETTE LGKZNG23-2019-SEP REGION: ALL
12.7	FROM MANDINI ALSO CHANGES PROCEED ALON	0047514 - MANDINI TO ESHOWE TAXI RANK TURN LEFT INTO ROAD NO.P459 BECOMING WHITE STREET AT ISITHEBE V INTO ROAD NO.P265, PROCEED ALONG AND TURN LEFT AND JOIN R102.TURN LEFT A IG R66, TURN LEFT INTO ROAD NO.P323 BECOMING JOHN ROSS HIGHWAY THEN RIGH O AND INTO A ROAD WHICH LEADS TO ESHOWE TAXI RANK.	ND
	FROM MANDINI STRAIGHT AND ALTERNATIVELY DRIVE ALONG R AND PROCEED / BUTHELEZI DRIV TAXI RANK. REVERSE ROUT FROM ESHOWE BACKWARDS US	TAXI RANK TURN RIGHT INTO ROAD NO.459 TURN LEFT INTO ROAD NO. 258 PROCEED TURN LEFT INTO R102 THEN DRIVE ALONG AS STATED ABOVE TO THE FINAL DESTINA ?: OAD NO.258 AND TURN LEFT INTO N2 FREE WAY THEN LEFT INTO R66 ESHOWE DIRE( ALONG R66 THEN LEFT TURN INTO KANGELA ROAD AND LEFT TURN IN TO MANGOSU /E AND LEFT INTO OSBORNE ROAD THEN RIGHT INTO A ROAD WHICH LEADS TO ESHO	TION. TION THU DWE COMING ROAD NO.P323 AND THEN DRIVE SBORNE ROAD, THEN RIGHT INTO
12.8	FROM MANDINI ALONG N2 FREE THEN TURN LEF STRAIGHT TO TH RETURN ROUTE	E BBA TAXI RANK DRIVE ALONG INKOSI MTUBATUBA ROAD THE TURN LEFT INTO INYATH	TO ROAD NO.P237/ R618 PROCEED ALONG KOSI MTUBATUBA ROAD THEN PROCEED
12.9	2206WA2209QTC FROM MANDINI GREEN STREET RETURN ROUTE	0047515 - UNIVERSITY PARK TO REKENS/ISITHEBE, SUNDUMBILI TO ISITHEBE INDUST TAXI RANK DRIVE ALONG AS DETAILED IN ROUTE 2 ABOVE THEN AT ISITHEBE TURN L THEN DRIVE ALONG ALL THE MAIN STREETS SUCH AS YELLOW STREET , BROWN STI UPON PICK-UP POINTS IN ISITHEBE INDUSTRIAL AREA DRIVE ALONG ALL MAIN STREE	EFT INTO BLUE STREET THEN GO ALONG REET, ORANGE STREET AND RED STREET.
12.10	FROM MANDINI	0047520 - MANDINI TAXI RANK TO EMPANGENI TAXI RANK TAXI RANK TO EMPANGENI TAXI RANK, TURN RIGHT FROM MANDINI ROBOT, TURN LE NGENI TAXI RANK DROP OFF AND PICK UP AT THE RANK, BACK TO MANDINI USING TH	
12.11	FROM MANDINI	0047527 - MANDINI TAXI RANK TO MKUZE TAXI RANK TAXI RANK MAKE USE OF OUTWARDS ROUTES AS DETAILED IN ROUTES 8 & 9 ABOVE, TE 14 ABOVE AND ARRIVE AT MKUZE TAXI RANK.	THEN ALONG R102 PROCEED ALONG AS

ð		Pepartment:		GAZETTE LGKZNG23-2019-SEP
Ę		ransport rovince of KwaZulu-Natal		REGION: ALL
1)	Application Number	er: APP0115426	2)	Gazette Number: LGKZNG23-2019-SEP
3)	Applicant: MJ NTC ID NO. 4509025365 Association: MON		4)	Applicant Address: PO BOX 689 EMONDLO KWAZULU-NATAL
5)	Existing Licence H ID NO. NOT APPLIC	lolder: NOT APPLICABLE CABLE	6)	3100 Existing Licence Holder Address: NOT APPLICABLE
7)	Type of application	: NEW OPERATING LICENCE	8)	Operating Licence Number: LGKZN0803000416
9)	Vehicle Type: MIN	BUS	10)	1 X 15 (SEATED) + 0 (STANDING)
11)	Region: ZULULAN	)		
12.1	22071022071000052	89 - CHARTER SERVICE		
			. NO PIC	CKING UP OR SETTING DOWN OF PASSENGERS EN ROUTE.
12.2	2207102207BP10052	2178 - MONDLO TO DUNDEE		
	GRACE, RIGHT TUP			SSENGERS, JOINING P411 ROAD, PASS POLICE STATION TO TAYSIDE, PROCEED WITH R33 / R68 TO DUNDEE TAXI RANK AND
12.3	2207102206LS10052	177 - MONDLO TO DURBAN		
	GLUCKSTADT TO N ULTRA CITY STOP ARGYLE, LEFT TO	FOR REFRESHMENTS, START BACK TO N2, PASS STANG	ESHOW	IE, TO GINGINDLOVU, RIGHŤ TO DOKODWENI TO N2, MANDINI TO FT TO BALLITO, RIGHT TO M4, PASS UMHLANGA ROCKS, RIGHT TO PROCEED AND TURN RIGHT TO BEREA ROAD TO N3, RIGHT OLD
12.4	2207102207J500052	179 - MONDLO TO VRYHEID		
	TURN RIGHT TO CF PASSENGERS TO M STREET, PARK STF SECOND ROUTE E BOREN, MARKET S	RESCENT STREET, PASS MPOFINI SECONDARY SCHOOL, AASONS STREET, EAST STREET, HIGH STREET, PRESIDE REET, EDWARD STREET, BACK TO CHURCH STREET AND VITERING VRYHEID, FROM R34, PASS LAKE SIDE, PROCE	, PASS V ENT STR O CROSS EDED TO BACK TO	O P463, PICK UP PASSENGERS ON ALL WARDS, TURN LEFT TO R34, VRYHEID STATION, PROCEED TO CHURCH STREET, DELIVERING REET, LANDROS STREET, DEPUTASIE STREET, WEST STREET, EMNE 5 UTRECHT STREET, TURN RIGHT TO SHOPRITE TAXI RANK, O EAST CROSS SOUTH STREET, UITLANDER, HEREN, AFRIKANER, O EAST STREET, TURN RIGHT TO HLOBANE STREET, SMALL STREET K TO MONDLO ALONG THE SAME ROUTE.
12.5	2207102202BQ1005	2180 - MONDLO TO NEWCASTLE		
	RIVER STORE, CRO		FT TO N	POLICE STATION, PROCEED TO P411, RIGHT TO P54, PASS BLOOD N11, TURN TO ALLEN STREET AT THE LAST ROBOT, TURN LEFT AND DUTE.
12.6	22071022071000052	82 - MONDLO TO NCOME PRISON		
	TO P258, RIGHT P5 PASSENGERS, RIG	4, RIGHT TO D1311, OFF LOAD AND LOAD PASSENGERS,	BACK T	RIGHT TO GOBINSIMBI STREET, PASS MONDLO POLICE STATION TO P54 TO BLOOD RIVER STORE, OFF LOAD AND LOAD RIGHT TO SHOPRITE TAXI RANK, OFF LOAD PASSENGERS AND
12.7	2207102207J500052	183 - MVUZINI TO VRYHEID		
	AVENUE TO P463,	PICKING UP PASSENGERS ON ALL MONDLO WARDS, LEF YHEID STATION, PROCEED TO CHURCH STREET, RIGHT	T TO R3	INI, PASS KWA MCHINSWAQNE CEMETRY, PROCEED TO 3RD 34, RIGHT TO CRESCENT STREET, PASS MPOFINI SECONDARY IDROS STREET, RIGHT TO SHOPRITE TAXI RANK, BACK TO MVUZINI
12.8	2207102207J500052	184 - MONDLO TO MHLONGO FARM		
	D238, CONTINUE T	O MHLONGO FARM TAXI RANK, OFF LOAD AND LOAD PAS		LEFT TO GOBINSIMBI STREET, JOIN P258, LEFT D1360, LEFT TO ERS, RETURN TO MONDLO THE SAME ROUTES.
12.9	2207I02207GY1005	2181 - MONDLO TO NQUTU		
	NTABABOMVU, TU	RN LEFT TO P54, PROCEED TO NQUTU, TURN LEFT TO TA		OCEED TO P258, PASS KWAMANYATHI BOTTLE STORE, PASS IK, RETURN BACK WITH PASSENGERS THE SAME ROUTE.
12.10	FROM MONDLO TA	RACE, RIGHT P54, LEFT INTO BLOOD RIVER TAXI RANK,		E, TURN LEFT INTO GOBINSIMBI STREET, PASS POLICE STATION AD AND PICK UP PASSENGERS, RETURN BACK TO MONDLO TAXI

Sec. 1		transport		
Z	ALL	Transport Province of KwaZulu-Natal		REGION: ALL
1)	Application Nur	nber: APP0115446	2)	Gazette Number: LGKZNG23-2019-SEP
3)	Applicant: G GE	ORGE	4)	Applicant Address: 68 ACROPOLIS STREET STARWOOD PHOENIX 4068
5)	Existing Licence ID NO. NOT APP	e Holder: NOT APPLICABLE PLICABLE	6)	Existing Licence Holder Address: NOT APPLICABLE
7)	Type of applicat	ion: NEW OPERATING LICENCE	8)	Operating Licence Number: 1263168
9)	Vehicle Type: M	INIBUS	10)	1 X 15 (SEATED) + 0 (STANDING)
11)	Region: GREAT	ER NORTH		
12.1	FROM PHOENIX PHOENIX HIGHV PASSENGERS, I UP PASSENGEF RIGHT TO WHIT	VAY, PICK UP PASSENGERS, RIGHT TO LONG BL LEFT TO FERNHAM DRIE, PICK UP PASSENGERS S, RIGHT TO ABERDARE DRIVE PICK UP PASSEI E HOUSE AND RETURN TO PHOENIX ON THE SA	JP PASSENGERS, LE JRY, PICK UP PASSE S INTO INDUSTRIAL F NGERS RIGHT TO PH	EFT TO LONGCROFT ROAD, PICK UP PASSENGERS, RIGHT TO ENGERS, CROSS PHOENIX HIGHWAY TO LENHAM DRIVE PICK UP ARK DRIVE PICK UP PASSENGERS LEFT TO HUNSLET DRIVE PICK HOENIX HIGHWAY, PICK UP PASSENGERS TO HILLHEAD DRIVE
12.2	FROM PHOEMIX RIDGECRORT D PASSENGERS, I CENTRE INTO R RISEGATE DRIV STONEBRIDGE PLAZA TAXI RAN	RIVE PICK UP PASSENGERS, RIGHT TO LONGBL LEFT TO EASTBURY DRIVE PICK UP PASSENGEF 103 LEFT INTO PHOENIX HIGHWAY, LEFT TO GR E, LEFT TO STONEBRIDGE DRIVE AGAIN, RIGHT DRIVE, LEFT TO ACARA STREET, LEFT TO STON IK NO.86.	JRRY DRIVE PICK UF RS, RIGHT TO WHITE EENBURY DRIVE, LE TO GREENBURY DF EBRIDGE DRIVE, LEI	GHT TO PHOENIX HIGHWAY PICK UP PASSENGERS, RIGHT TO PASSENGERS, LEFT TO CROFTBURY DRIVE PICK UP HOUSE SHOPPING CENTRE. FROM WHITE HOUSE SHOPPING FFT TO DALEVIEW DRIVE, LEFT TO STONEBRIDGE DRIVE, LEFT TO IVE, LEFT TO TOWER ROAD, LEFT TO CARDINAL ROAD, RIGHT TO TT O PHOENIX HIGHWAY, RIGHT TO PANDORA INTO PHOENIX
12.3	FROM PHOENIX PASSENGERS, I UP PASSENGEF INDUTRIAL PAR TO CRANBROOI	NTO LENHAM DRIVE PICK UP PASSENGERS, LEI IS AND RETURN AT THE CLINIC, PICK UP PASSE K PICK UP PASSENGERS RIGHT TO PHOENIX HIK ( DRIVE PICK UP PASSENGERS, RIGHT TO ROCK	TO LONGCROFT PICI FT TO WHETSTONE NGERS, LEFT TO FE GHWAY PICK UP PAS KFORD DRIVE. LEFT	K UP PASSENGERS, RIGHT TO LONGBURY DRIVE PICK UP DRIVE, PICK UP PASSENGERS, LEFT TO BROOKSTONE DRIVE PICK RNHAM DRIVE PICK UP PASSENGERS, LEFT TO PHOENIX SSENGERS LEFT TO CLAYFIELD DRIVE PICK UP PASSENGERS, LEF TO REDBURY DRIVE, LEFT TO RUSTON PLACE PICK UP INTO WHITE HOUSE AND RETURN ON THE SAME ROUTE.
12.4	FROM PHOENIX RIGHT TO J G C PASSENGERS, I UP PASSENGER ROAD PICK UP I ESLEEN CRESC LEFT TO WESTH RIGHT TO CHIPI ON WESTHAM F RIGH TO TOTTE TO WESTHAM	HAMPION DRIVE PICK UP PASSENGERS, RIGHT LEFT TO RUEFORD AVENUE PICK UP PASSENGE IS, LEFT TO NORTHCROFT AVENUE PICK UP PAS PASSENGERS, RIGHT TO ESLEEN CRESCENT PIL ENT PICK UP PASSENGERS RIGHT TO RUFFLEE HAM DRIVE, PICK UP PASSENGERS RIGHT TO PENHAM ROAD PICK UP PASSENGERS RIGHT TO IOAD, PICK UP PASSENGERS LEFT TO HEXHAM NHAM PLACE, PICK UP PASSENGERS LEFT TO H	TO BRAISFORD AVE ERS, LEFT TO SUNFC SSENGERS LEFT TO CK UP PASSENGERS IN ROAD PICK UP PA EXHAM ROAD, PICK UP PAS HEXHAM, LEFT TO TN PICK UP PASSENGEI	SSENGERS, RIGHT TO PHATHEON STREET PICK UP PASSENGERS, NUE PICK UP PASSENGERS INTO TATFORD AVENUE PICK UP NRD AVENUE PIC UP PASSENGERS, RIGHT TO LENHAM DRIVE PICK AVELEN CRESCENT PICK UP PASSENGERS RIGHT TO NEDLEN SLEFT TO NORTHCROFT DRIVE PICK UP PASSENGERS, LEFT TO SSENGERS, RIGHT TO LENHAM DRIVE PICK UP PASSENGERS, IP PASSENGERS, LEFT TO IVERHAM ROAD, PICK UP PASSENGERS, ICK UP PASSENGERS AND TURN BACK AT KWAMAMBA STORES SENGERS LEFT TO BROCKSFERN ROAD, PICK UP PASSENGERS WICKENHAM PLACE PICK UP PASSENGERS LEFT TO ROKOKSFERS NOCKSFERN ROAD, PICK UP PASSENGERS NICKENHAM PLACE PICK UP PASSENGERS LEFT TO HEXAM, LEFT 38 RIGHT TO JG CHAMPION DRIVE PICK UP PASSENGERS LEFT TO
12.5	FROM PHOENIX LEFT TO HANNA PASSENGERS, I DRIVE PICK UP CANEHAVEN DF	FORD DRIVE PICK UP PASSENGERS, RIGHT TO LEFT TO PALMVIEW DRIVE PICK UP PASSENGER PASSENGERS LEFT TO PALMVIEW DRIVE PICK (	ROAD PICK UP PASSI CANEHAVEN DRIVE RS, RIGHT TO TRENA JP PASSENGERS RIG RD DRIVE PICK UP P	ENGERS, RIGHT TO PHOENIX HIGHWAY PICK UP PASSENGERS, PICK UP PASSENGERS, RIGHT TO JG CHAMPION DRIVE PICK UP NCE PARK DRIVE PICK UP PASSENGERS, LEFT TO CENTRAL PARK 3HT TO JG CHAMPION DRIVE PICK UP PASSENGERS, LEFT TO ASSENGERS RIGHT TO PHOENIX HIGHWAY PICK UP RANK NO.36 IN PHOENIX PLAZA.
12.6	FROM PHOENIX UP PASSENGEF DRIVE PICK UP HANNAFORD DF LEFT TO CARDH TO TENANCE P/ PASSENGERS, I PICK UP PASSE	IS RIGHT TO CHARTFORD DRIVE PCICK UP PASS PASSENGERS, RIGHT TO ALLENFORD DRIVE PIC NIVE PICK UP PASSENGERS, LEFT TO CANEHAVI IAM DRIVE AND RETURN ON CARDHAM DRIVE T NRK DRIVE PICK UP PASSENGERS, RIGHT TO CE RIGHT TO CRESTBROOK DRIVE PICK UP PASSEN	AHT TO PANDORA RC SENGERS, RIGHT TC CK UP PASSENGERS EN DRIVE PICK UP P O JOIN CRESTBROO ENTRAL PARK DRIVE NGERS, LEFT TO BR PASSENGERS, RIGH	DAD PICK UP PASSENGERS RIGHT TO PHARTHENON STREET PICK O CHARTFORD DRIVE PICK UP PASSENGERS, LEFT TO SUNFORD I, LEFT TO DIPSIDE ROAD PICK UP PASSENGERS, LEFT TO ASSENGERS, INTO BROOKDALE DRIVE PICKUP PASSENGERS , K DRIVE, LEFT TO PALMVIEW DRIVE PICK UP PASSENGERS LEFT PICKUP PASSENGERS, RIGHT TOPALMVIEW DRIVE PICKUP DOKDALE DRIVE PICK UP PASSENGERS TO CANEHAVEN DRIVE IT TO PHOENIX HIGHWAY, PICK UP PASSENGERS, LEFT TO NIX PLAZA.
12.7	FROM PHOENIX HIGHWAY PICK RUDMORE DRIV PASSENGERS, I PICK UP PASSE HANNAFORD DF	UP PASSENGERS, LEFT TO STANMORE DRIVE P E PICK UP PASSENGERS, LEFT TO FORESTHAV LEFT TO JG CHAMPION PICK UP PASSENGERS, I NGERS, LEFT TO CANEHAVEN DRIVE PICK UP P.	PICK UP PASSENGEF EN DRIVE PICK UP F LEFT TO CANEHAVE ASSENGERS, LEFT 1	TO PARTHENON PICK UP PASSENGERS, RIGHT TO PHOENIX IS, LEFT TO GROVE END DRIVE PICK UP PASSENGERS, LEFT TO ASSENGERS, RIGHT TO VIEWHAVEN DRIVE PICK UP N DRIVE PICK UP PASSENGERS, LEFT TO FOREST HAVEN DRIVE TO FOREST HAVEN DRIVE PICK UP PASSENGERS, RIGHT TO PASSENGERS, LEFT TO LONGCROFT, RIGHT TO PANDORA ROAD

		<b>transport</b> Department: Transport Province of KwaZulu-Nata	GAZETTE LGKZNG23-2019-SEP REGION: ALL
12.8	FROM PHOENIX WHITEHOUSE PI LEFT TO M27 (JA PHOENIX TO VE FROM PHOENIX PASSENGERS R UP PASSENGER STREET TAXI RA RETURN ROUTE	ICK UP POINT, PICK UP PASSENGERS ISBU NGCOBO DRIVE) INTO IRELAND S RULAM (ALTERNATIVE ROUTE) TAXI RANK NO.86 PICK UP PASSENGI IGHT TO INDUSTRIAL PARK PICK UP F S, LEFT TO JG CHAMPION DRIVE PICH INK IN VERULAM. STREET TAXI RANK IN VERULAM, INTI	HIGHWAY PCIK UP PASSENGER, TO RANK NO.103 PICK UP PASSENGERS, RIGHT TO CONTINUE TO MT EDGECOMBE PICK UP POINT PICK UP PASSENGERS CONTINUE ON R103, TREET VERULAM AND RETURN ON THE SAME ROUTE. ERS LEFT TO PEGASUS STREET PICK UP PASSENGERS LEFT TO PHOENIX HIGHWAY PCIK UP PASSENGERS, RIGHT TO FERNHAM DRIVE PICK UP PASSENGERS, LEFT TO LENHAM DRIVE PICK ( UP PASSENGERS, LEFT TO R102 (GOPALAL HURBANS) RIGHT TO M27, LEFT RO IRELNAD
12.9	FROM PHOENIX PICK UP PASSE	NGERS RIGHT TO PHOENIX HIGHWAY	PICK UP PASSENGERS LEFT TO PANDORA STREET PICK UP PASSENGERS LEFT TO PARTHENON PICK UP PASSENGERS RIGHT TO R102, LEFT TO SIPHOSETHU ROAD, LEFT TO FLANDERS DRIVE N TO PHOENIX PLAZA TAXI RANK NO.86 IN PHOENIX PLAZA ON THE SAME ROUTE.
12.10	FROM PHOENIX PARTHENON PIC FLANDERS DRIV STREET, LEFT T RANK 39 IN DUR FROM BRAMFISI RANK 57 IN DUR FROM JULIUS N RANK 250 IN DUI	X: UP PASSENGERS, RIGHT TOPHOE! (E, INTO M41, RIGHT INTO BRAMFISHE O A B XUMA STREET INTO RANK NO.7 BAN HER ROAD LEFT TO GREY STREET LE BAN YERERE AVENUE RIGHT TO MARKET RBAN HER ROAD INTO DAVID WEBSTER STF	PICK UP PASSENGERS, LEFT TO PANDORA STREET PICK UP PASSENGERS, LEFT TO NIX HIGHWAY PICK UP PASSENGERS, RIGHT TO R102, LEFT TO SIPHOSETHU ROAD, LEFT TO R ROAD, LEFT TO SOLDIERS WAY LEFT TO DENNIS HURLEY STREET, LEFT TO INGCUCE 9 IN DURBAN. FT TO PRINCE EDWARD STREET TO RANK NO.39 IN DURBAN AND RETURN TO PHOENIX. ROAD RIGHT TO JOHANNES NKOSI STREET TO RANK 57 IN DURBAN AND RETURN TO PHOENIX. REET RIGHT TO JULIUS NYERERE AVENUE, RIGHT TO MARKET ROAD TAXI RANKNO.250 AND

		transport		GAZETTE	
2		Transport Province of KwaZulu-Natal		LGKZNG23-2019-SEP REGION: ALL	
1)	Application Nur	nber: APP0115449	2)	Gazette Number: LGKZNG23-2019-SEP	
3)	Applicant: M N ID NO. 7003085	PHEKUN	4)	Applicant Address: 28 KENTUCKY DRIVE VIRGINA DURBAN NORTH 4051	
5)	Existing Licenc ID NO. NOT APP	e Holder: NOT APPLICABLE PLICABLE	6)	Existing Licence Holder Address: NOT APPLICABLE	
7)	Type of applicat	tion: NEW OPERATING LICENCE	8)	Operating Licence Number: 1262803	
9)	Vehicle Type: N	INIBUS TAXI	10)	1 X 9-16 (SEATED) + 0 (STANDING)	
11)	Region: GREAT	ER NORTH			
12.1	FROM PHOENIX PHOENIX HIGH PASSENGERS, I UP PASSENGEF	VAY, PICK UP PASSENGERS, RIGHT TO LOI LEFT TO FERNHAM DRIE, PICK UP PASSEN	ICK UP PASSENGERS, L NG BURY, PICK UP PASS GERS INTO INDUSTRIAL ASSENGERS RIGHT TO P	LEFT TO LONGCROFT ROAD, PICK UP PASSENGERS, RIGHT TO SENGERS, CROSS PHOENIX HIGHWAY TO LENHAM DRIVE PICK UP PARK DRIVE PICK UP PASSENGERS LEFT TO HUNSLET DRIVE PICK PHOENIX HIGHWAY, PICK UP PASSENGERS TO HILLHEAD DRIVE	
12.2	FROM PHOEMIX RIDGECRORT D PASSENGERS, I CENTRE INTO F RISEGATE DRIV	RIVE PICK UP PASSENGERS, RIGHT TO LO LEFT TO EASTBURY DRIVE PICK UP PASSE 1103 LEFT INTO PHOENIX HIGHWAY, LEFT T E, LEFT TO STONEBRIDGE DRIVE AGAIN, R DRIVE, LEFT TO ACARA STREET, LEFT TO S	NGBURRY DRIVE PICK U NGERS, RIGHT TO WHIT O GREENBURY DRIVE, L IGHT TO GREENBURY D	RIGHT TO PHOENIX HIGHWAY PICK UP PASSENGERS, RIGHT TO UP PASSENGERS, LEFT TO CROFTBURY DRIVE PICK UP TE HOUSE SHOPPING CENTRE. FROM WHITE HOUSE SHOPPING LEFT TO DALEVIEW DRIVE, LEFT TO STONEBRIDGE DRIVE, LEFT TO DRIVE, LEFT TO TOWER ROAD, LEFT TO CARDINAL ROAD, RIGHT TO EFT TO PHOENIX HIGHWAY, RIGHT TO PANDORA INTO PHOENIX	
12.3	FROM PHOENIX PASSENGERS, UP PASSENGER INDUTRIAL PAR TO CRANBROOM	NTO LENHAM DRIVE PICK UP PASSENGER IS AND RETURN AT THE CLINIC, PICK UP P K PICK UP PASSENGERS RIGHT TO PHOEN K DRIVE PICK UP PASSENGERS, RIGHT TO	GHT TO LONGCROFT PIC 5, LEFT TO WHETSTONE ASSENGERS, LEFT TO FE IX HIGHWAY PICK UP PA ROCKFORD DRIVE, LEFT	ICK UP PASSENGERS, RIGHT TO LONGBURY DRIVE PICK UP E DRIVE, PICK UP PASSENGERS, LEFT TO BROOKSTONE DRIVE PICK FERNHAM DRIVE PICK UP PASSENGERS, LEFT TO PHOENIX ASSENGERS LEFT TO CLAYFIELD DRIVE PICK UP PASSENGERS, LEF T TO REDBURY DRIVE, LEFT TO RUSTON PLACE PICK UP 03 INTO WHITE HOUSE AND RETURN ON THE SAME ROUTE.	
12.4	FROM PHOENIX RIGHT TO J G C PASSENGERS, J UP PASSENGER ROAD PICK UP ESLEEN CRESC TO WESTHAM F RIGH TO CHIPI ON WESTHAM F RIGH TO TOTTE TO WESTHAM	HAMPION DRIVE PICK UP PASSENGERS, RI LEFT TO RUEFORD AVENUE PICK UP PASS IS, LEFT TO NORTHCROPT AVENUE PICK U PASSENGERS, RIGHT TO ESLEEN CRESCEI ENT PICK UP PASSENGERS RIGHT TO RUF RIVE, PICK UP PASSENGERS RIGHT TO HE PENHAM ROAD PICK UP PASSENGERS RIG IOAD, PICK UP PASSENGERS LEFT TO HEX NHAM PLACE, PICK UP PASSENGERS LEFT	GHT TO BRAISFORD AVI ENGERS, LEFT TO SUNF P ASSENGERS LEFT TO NT PICK UP PASSENGER FLEEN ROAD PICK UP P, XHAM ROAD, PICK UP PA HT TO WESTHAM ROAD HAM ROAD, PICK UP PASSENGE TO HEXHAM, LEFT TO T HAM PICK UP PASSENGE	ASSENGERS, RIGHT TO PHATHEON STREET PICK UP PASSENGERS /ENUE PICK UP PASSENGERS INTO TATFORD AVENUE PICK UP FORD AVENUE PIC UP PASSENGERS, RIGHT TO LENHAM DRIVE PIC/ O AVELEN CRESCENT PICK UP PASSENGERS RIGHT TO NEDLEN RS LEFT TO NORTHCROFT DRIVE PICK UP PASSENGERS, LEFT TO PASSENGERS, RIGHT TO LENHAM DRIVE PICK UP PASSENGERS, LEFT PASSENGERS, LEFT TO IVERHAM ROAD, PICK UP PASSENGERS ISSENGERS RIGHT TO BROCKSFERN ROAD, PICK UP PASSENGERS SSENGERS LEFT TO BROCKSFERN ROAD, PICK UP PASSENGERS TWICKENHAM PLACE PICK UP PASSENGERS LEFT TO HEXAM, LEFT ERS RIGHT TO JG CHAMPION DRIVE PICK UP PASSENGERS LEFT TO 3.	
12.5	FROM PHOENIX LEFT TO HANNA PASSENGERS, I DRIVE PICK UP CANEHAVEN DF	VFORD DRIVE PICK UP PASSENGERS, RIGH LEFT TO PALMVIEW DRIVE PICK UP PASSE PASSENGERS LEFT TO PALMVIEW DRIVE F	SUS ROAD PICK UP PASS T TO CANEHAVEN DRIVE NGERS, RIGHT TO TREN. ICK UP PASSENGERS R IAFORD DRIVE PICK UP	SENGERS, RIGHT TO PHOENIX HIGHWAY PICK UP PASSENGERS, E PICK UP PASSENGERS, RIGHT TO JG CHAMPION DRIVE PICK UP VANCE PARK DRIVE PICK UP PASSENGERS, LEFT TO CENTRAL PARH RIGHT TO JG CHAMPION DRIVE PICK UP PASSENGERS, LEFT TO PASSENGERS RIGHT TO PHOENIX HIGHWAY PICK UP XI RANK NO.86 IN PHOENIX PLAZA.	
12.6	KZPRERC2759643 - TERRANCE MANOR ROUTE UNTI 15, 19, 20, 23 AND 24 FROM PHOENIX PLAZA RANK NO.86 PICK UP PASSENGERS, RIGHT TO PANDORA ROAD PICK UP PASSENGERS RIGHT TO PHARTHENON STREET PICK UP PASSENGERS RIGHT TO CHARTFORD DRIVE PICK UP PASSENGERS, RIGHT TO CHARTFORD DRIVE PICK UP PASSENGERS, LEFT TO SUNFORD DRIVE PICK UP PASSENGERS, RIGHT TO ALLENFORD DRIVE PICK UP PASSENGERS, LEFT TO DIPSIDE ROAD PICK UP PASSENGERS, LEFT TO HANNAFORD DRIVE PICK UP PASSENGERS, LEFT TO CANEHAVEN DRIVE PICK UP PASSENGERS, INTO BROOKDALE DRIVE PICK UP PASSENGERS, LEFT TO CARDHAM DRIVE PICK UP PASSENGERS, LEFT TO CANEHAVEN DRIVE PICK UP PASSENGERS, INTO BROOKDALE DRIVE PICK UP PASSENGERS, LEFT TO CARDHAM DRIVE PICK UP PASSENGERS, RIGHT TO CENTRAL PARK DRIVE PICKUP PASSENGERS, RIGHT TOPALMVIEW DRIVE PICK UP PASSENGERS TO TENANCE PARK DRIVE PICK UP PASSENGERS, RIGHT TO CENTRAL PARK DRIVE PICKUP PASSENGERS, RIGHT TOPALMVIEW DRIVE PICK UP PASSENGERS, PASSENGERS, RIGHT TO CRESTBROOK DRIVE PICK UP PASSENGERS, LEFT TO BROOKDALE DRIVE PICK UP PASSENGERS TO CANEHAVEN DRIVE PICK UP PASSENGERS, RIGHT TO HANNAFORD DRIVE PICK UP PASSENGERS, RIGHT TO PASSENGERS, RIGHT TO PASSENGERS, LEFT TO LONGCROFT, RIGHT TO PANDORA STREET TO PHOENIX TAXI RANK NO.86 IN PHOENIX HIGHWAY, PICK UP PASSENGERS, LEFT TO LONGCROFT, RIGHT TO PANDORA STREET TO PHOENIX TAXI RANK NO.86 IN PHOENIX PLAZA.				
12.7	FROM PHOENIX HIGHWAY PICK RUDMORE DRIV PASSENGERS, PICK UP PASSE HANNAFORD DI	UP PASSENGERS, LEFT TO STANMORE DR TE PICK UP PASSENGERS, LEFT TO FORES LEFT TO JG CHAMPION PICK UP PASSENGE NGERS, LEFT TO CANEHAVEN DRIVE PICK	IVE PICK UP PASSENGE THAVEN DRIVE PICK UP RS, LEFT TO CANEHAVE UP PASSENGERS, LEFT	T TO PARTHENON PICK UP PASSENGERS, RIGHT TO PHOENIX ERS, LEFT TO GROVE END DRIVE PICK UP PASSENGERS, LEFT TO PASSENGERS, RIGHT TO VIEWHAVEN DRIVE PICK UP (EN DRIVE PICK UP PASSENGERS, LEFT TO FOREST HAVEN DRIVE TO FOREST HAVEN DRIVE PICK UP PASSENGERS, RIGHT TO JP PASSENGERS, LEFT TO LONGCROFT, RIGHT TO PANDORA ROAD	

		<b>transport</b> Department: Transport Province of KwaZulu-Nata	GAZETTE LGKZNG23-2019-SEP REGION: ALL
12.8	FROM PHOENIX WHITEHOUSE PJ LEFT TO M27 (JA PHOENIX TO VE FROM PHOENIX PASSENGERS R UP PASSENGERS STREET TAXI RA RETURN ROUTE	ICK UP POINT, PICK UP PASSENGERS IBU NGCOBO DRIVE) INTO IRELAND S RULAM (ALTERNATIVE ROUTE) TAXI RANK NO.86 PICK UP PASSENG IGHT TO INDUSTRIAL PARK PICK UP I S, LEFT TO JG CHAMPION DRIVE PICI INK IN VERULAM.	HIGHWAY PCIK UP PASSENGER, TO RANK NO.103 PICK UP PASSENGERS, RIGHT TO CONTINUE TO MT EDGECOMBE PICK UP POINT PICK UP PASSENGERS CONTINUE ON R103, TREET VERULAM AND RETURN ON THE SAME ROUTE. ERS LEFT TO PEGASUS STREET PICK UP PASSENGERS LEFT TO PHOENIX HIGHWAY PCIK UP PASSENGERS, RIGHT TO FERNHAM DRIVE PICK UP PASSENGERS, LEFT TO LENHAM DRIVE PICK ( UP PASSENGERS, LEFT TO R102 (GOPALAL HURBANS) RIGHT TO M27, LEFT RO IRELNAD
12.9	FROM PHOENIX PICK UP PASSE	NGERS RIGHT TO PHOENIX HIGHWAY	PICK UP PASSENGERS LEFT TO PANDORA STREET PICK UP PASSENGERS LEFT TO PARTHENON PICK UP PASSENGERS RIGHT TO R102, LEFT TO SIPHOSETHU ROAD, LEFT TO FLANDERS DRIVE N TO PHOENIX PLAZA TAXI RANK NO.86 IN PHOENIX PLAZA ON THE SAME ROUTE.
12.10	FROM PHOENIX PARTHENON PIC FLANDERS DRIV STREET, LEFT T RANK 39 IN DUR FROM BRAMFISI RANK 57 IN DUR FROM JULIUS N RANK 250 IN DUI	X: UP PASSENGERS, RIGHT TOPHOE (F., INTO M41, RIGHT INTO BRAMFISHE O A B XUMA STREET INTO RANK NO.: BAN HER ROAD LEFT TO GREY STREET LE BAN YERERE AVENUE RIGHT TO MARKET RBAN HER ROAD INTO DAVID WEBSTER STI	PICK UP PASSENGERS, LEFT TO PANDORA STREET PICK UP PASSENGERS, LEFT TO NIX HIGHWAY PICK UP PASSENGERS, RIGHT TO R102, LEFT TO SIPHOSETHU ROAD, LEFT TO R ROAD, LEFT TO SOLDIERS WAY LEFT TO DENNIS HURLEY STREET, LEFT TO INGCUCE 9 IN DURBAN. FT TO PRINCE EDWARD STREET TO RANK NO.39 IN DURBAN AND RETURN TO PHOENIX. ROAD RIGHT TO JOHANNES NKOSI STREET TO RANK 57 IN DURBAN AND RETURN TO PHOENIX. REET RIGHT TO JULIUS NYERERE AVENUE, RIGHT TO MARKET ROAD TAXI RANKNO.250 AND

		<b>transport</b> Department: Transport <b>Province of KwaZulu-Natal</b>		GAZETTE LGKZNG23-2019-SEP REGION: ALL	
1) 3)	Application Num Applicant: M N Pl ID NO. 700308516 Association: PHC	HEKUN	2) 4)	Gazette Number: LGKZNG23-2019-SEP Applicant Address: 28 KENTUCKY DRIVE VIRGINA DURBAN NORTH 4051	
5)	Existing Licence ID NO. NOT APPL	Holder: NOT APPLICABLE ICABLE	6)	Existing Licence Holder Address: NOT APPLICABLE	
7)	Type of application	n: NEW OPERATING LICENCE	8)	Operating Licence Number: 1268106	
9)	Vehicle Type: Mil		10)	1 X 9-16 (SEATED) + 0 (STANDING)	
11)	Region: GREATE	RNORTH			
12.1	FROM PHOENIX T PHOENIX HIGHWA PASSENGERS, LE UP PASSENGERS	AY, PICK UP PASSENGERS, RIGHT TO LONG BU FT TO FERNHAM DRIE, PICK UP PASSENGERS	P PASSENGERS, LE RY, PICK UP PASSE INTO INDUSTRIAL F IGERS RIGHT TO PI	EFT TO LONGCROFT ROAD, PICK UP PASSENGERS, RIGHT TO INGERS, CROSS PHOENIX HIGHWAY TO LENHAM DRIVE PICK UP PARK DRIVE PICK UP PASSENGERS LEFT TO HUNSLET DRIVE PICK HOENIX HIGHWAY, PICK UP PASSENGERS TO HILLHEAD DRIVE	
12.2	FROM PHOEMIX T RIDGECRORT DR PASSENGERS, LE CENTRE INTO R1 RISEGATE DRIVE	IVE PICK UP PASSENGERS, RIGHT TO LONGBU FT TO EASTBURY DRIVE PICK UP PASSENGER 33 LEFT INTO PHOENIX HIGHWAY, LEFT TO GRU LEFT TO STONEBRIDGE DRIVE AGAIN, RIGHT RIVE, LEFT TO ACARA STREET, LEFT TO STONE	RRY DRIVE PICK UF S, RIGHT TO WHITE EENBURY DRIVE, LE TO GREENBURY DF	IGHT TO PHOENIX HIGHWAY PICK UP PASSENGERS, RIGHT TO PASSENGERS, LEFT TO CROFTBURY DRIVE PICK UP HOUSE SHOPPING CENTRE. FROM WHITE HOUSE SHOPPING EFT TO DALEVIEW DRIVE, LEFT TO STONEBRIDGE DRIVE, LEFT TO IVE, LEFT TO TOWER ROAD, LEFT TO CARDINAL ROAD, RIGHT TO FT TO PHOENIX HIGHWAY, RIGHT TO PANDORA INTO PHOENIX	
12.3	FROM PHOENIX T PASSENGERS, IN UP PASSENGERS INDUTRIAL PARK TO CRANBROOK	TO LENHAM DRIVE PICK UP PASSENGERS, LEF AND RETURN AT THE CLINIC, PICK UP PASSEN PICK UP PASSENGERS RIGHT TO PHOENIX HIG DRIVE PICK UP PASSENGERS, RIGHT TO ROCK	O LONGCROFT PIC T TO WHETSTONE JGERS, LEFT TO FE GHWAY PICK UP PAS FORD DRIVE, LEFT	K UP PASSENGERS, RIGHT TO LONGBURY DRIVE PICK UP DRIVE, PICK UP PASSENGERS, LEFT TO BROOKSTONE DRIVE PICK RNHAM DRIVE PICK UP PASSENGERS, LEFT TO PHOENIX SSENGERS LEFT TO CLAYFIELD DRIVE PICK UP PASSENGERS, LEF TO REDBURY DRIVE, LEFT TO RUSTON PLACE PICK UP INTO WHITE HOUSE AND RETURN ON THE SAME ROUTE.	
12.4	FROM PHOENIX F RIGHT TO J G CH PASSENGERS, LL UP PASSENGERS ROAD PICK UP P, ESLEEN CRESCE LEFT TO WESTHA RIGHT TO CHIPPI ON WESTHAM RC RIGH TO TOTTEN TO WESTHAM RC	AMPION DRIVE PICK UP PASSENGERS, RIGHT T FT TO RUEFORD AVENUE PICK UP PASSENGEI LEFT TO NORTHCROFT AVENUE PICK UP PAS SSENGERS, RIGHT TO ESLEEN CRESCENT PIC NT PICK UP PASSENGERS RIGHT TO RUFFLEE M DRIVE, PICK UP PASSENGERS RIGHT TO HE INHAM ROAD PICK UP PASSENGERS RIGHT TO AD, PICK UP PASSENGERS LEFT TO HEXHAM F AMM PLACE, PICK UP PASSENGERS LEFT TO HEXHAM	TO BRAISFORD AVE RS, LEFT TO SUNFC SENGERS LEFT TO X UP PASSENGERS N ROAD PICK UP PA XHAM ROAD, PICK UP PA ROAD, PICK UP PAS ROAD, PICK UP PAS EXHAM, LEFT TO TH ICK UP PASSENGE!	SSENGERS, RIGHT TO PHATHEON STREET PICK UP PASSENGERS, INUE PICK UP PASSENGERS INTO TATFORD AVENUE PICK UP DRD AVENUE PIC UP PASSENGERS, RIGHT TO LENHAM DRIVE PICK AVELEN CRESCENT PICK UP PASSENGERS RIGHT TO NEDLEN S LEFT TO NORTHCROFT DRIVE PICK UP PASSENGERS, LEFT TO ISSENGERS RIGHT TO LENHAM DRIVE PICK UP PASSENGERS, UP PASSENGERS, LEFT TO IVERHAM ROAD, PICK UP PASSENGERS SENGERS RIGHT TO BROKSFERN ROAD, PICK UP PASSENGERS SENGERS LEFT TO BROOKSFERN ROAD, PICK UP PASSENGERS WICKENHAM PLACE PICK UP PASSENGERS LEFT TO HEXAM, LEFT RS RIGHT TO JG CHAMPION DRIVE PICK UP PASSENGERS LEFT TO	
12.5	FROM PHOENIX F LEFT TO HANNAF PASSENGERS, LE DRIVE PICK UP P. CANEHAVEN DRIV	ORD DRIVE PICK UP PASSENGERS, RIGHT TO ( FT TO PALMVIEW DRIVE PICK UP PASSENGER: ASSENGERS LEFT TO PALMVIEW DRIVE PICK U	OAD PICK UP PASSI CANEHAVEN DRIVE S, RIGHT TO TRENA P PASSENGERS RIG D DRIVE PICK UP P	ENGERS, RIGHT TO PHOENIX HIGHWAY PICK UP PASSENGERS, PICK UP PASSENGERS, RIGHT TO JG CHAMPION DRIVE PICK UP INCE PARK DRIVE PICK UP PASSENGERS, LEFT TO CENTRAL PARK GHT TO JG CHAMPION DRIVE PICK UP PASSENGERS, LEFT TO PASSENGERS RIGHT TO PHOENIX HIGHWAY PICK UP RANK NO.86 IN PHOENIX PLAZA.	
12.6	KZPRERC2759643 - TERRANCE MANOR ROUTE UNTI 15, 19, 20, 23 AND 24 FROM PHOENIX PLAZA RANK NO.86 PICK UP PASSENGERS, RIGHT TO PANDORA ROAD PICK UP PASSENGERS RIGHT TO PHARTHENON STREET PICK UP PASSENGERS RIGHT TO CHARTFORD DRIVE PCICK UP PASSENGERS, RIGHT TO CHARTFORD DRIVE PICK UP PASSENGERS, LEFT TO SUNFORD DRIVE PICK UP PASSENGERS, RIGHT TO ALLENFORD DRIVE PICK UP PASSENGERS, LEFT TO DIPSIDE ROAD PICK UP PASSENGERS, LEFT TO HANNAFORD DRIVE PICK UP PASSENGERS, LEFT TO CANEHAVEN DRIVE PICK UP PASSENGERS, INTO BROOKDALE DRIVE PICK UP PASSENGERS, LEFT TO CARDHAM DRIVE PICK UP PASSENGERS, LEFT TO CANEHAVEN DRIVE PICK UP PASSENGERS, INTO BROOKDALE DRIVE PICK UP PASSENGERS, LEFT TO CARDHAM DRIVE AND RETURN ON CARDHAM DRIVE TO JOIN CRESTBROOK DRIVE, LEFT TO PALMVIEW DRIVE PICK UP PASSENGERS LEFT TO TENANCE PARK DRIVE PICK UP PASSENGERS, RIGHT TO CENTRAL PARK DRIVE PICKUP PASSENGERS, RIGHT TOPALMVIEW DRIVE PICK UP PASSENGERS, RIGHT TO CRESTBROOK DRIVE PICK UP PASSENGERS, LEFT TO BROOKDALE DRIVE PICK UP PASSENGERS TO CANEHAVEN DRIVE PICK UP PASSENGERS, RIGHT TO HANNAFORD DRIVE PICK UP PASSENGERS, RIGHT TO PASSENGERS, LEFT TO DRIVE PICK UP PASSENGERS, RIGHT TO CANEHAVEN DRIVE PICK UP PASSENGERS, RIGHT TO CANEHAVEN DRIVE PICK UP PASSENGERS, RIGHT TO PALMVIEW DRIVE PICKUP PASSENGERS, RIGHT TO HANNAFORD DRIVE PICK UP PASSENGERS, RIGHT TO PASSENGERS, LEFT TO DRIVE PICK UP PASSENGERS, RIGHT TO HANNAFORD DRIVE PICK UP PASSENGERS, LEFT TO DRIVE PICK UP PASSENGERS, RIGHT TO HANNAFORD DRIVE PICK UP PASSENGERS, LEFT TO DRIVE PICK UP PASSENGERS, RIGHT TO HANNAFORD DRIVE PICK UP PASSENGERS, LEFT TO DRIVE PICK UP PASSENGERS, RIGHT TO HANNAFORD DRIVE PICK UP PASSENGERS, LEFT TO DRIVE PICK UP PASSENGERS, RIGHT TO HANNAFORD DRIVE PICK UP PASSENGERS, LEFT TO DRIVE PICK UP PASSENGERS, RIGHT TO HANNAFORD DRIVE PICK UP PASSENGERS, LEFT TO DRIVE PICK UP PASSENGERS, RIGHT TO PICK UP PASSENGERS, LEFT TO DRIVE PICK UP PASSENGERS, LEFT TO DHOENIX TO PICK UP PASSENGERS, LEFT TO DRIVE PICK UP PASSENGERS, RIGHT TO PICK UP PASSENGERS, LEFT TO DIPICH				
12.7	FROM PHOENIX T HIGHWAY PICK U RUDMORE DRIVE PASSENGERS, LE PICK UP PASSEN HANNAFORD DRI	P PASSENGERS, LEFT TO STANMORE DRIVE PI PICK UP PASSENGERS, LEFT TO FORESTHAVE FT TO JG CHAMPION PICK UP PASSENGERS, L 3ERS, LEFT TO CANEHAVEN DRIVE PICK UP PA	CK UP PASSENGEF EN DRIVE PICK UP F EFT TO CANEHAVE ASSENGERS, LEFT 1	TO PARTHENON PICK UP PASSENGERS, RIGHT TO PHOENIX IS, LEFT TO GROVE END DRIVE PICK UP PASSENGERS, LEFT TO "ASSENGERS, RIGHT TO VIEWHAVEN DRIVE PICK UP N DRIVE PICK UP PASSENGERS, LEFT TO FOREST HAVEN DRIVE TO FOREST HAVEN DRIVE PICK UP PASSENGERS, RIGHT TO PASSENGERS, LEFT TO LONGCROFT, RIGHT TO PANDORA ROAD	

## **CONTINUES ON PAGE 130 - PART 2**

This gazette is also available free online at www.gpwonline.co.za



KwaZulu-Natal Province KwaZulu-Natal Provinsie

ISIFUNDAZWE SAKWAZULU-NATALI

## Provincial Gazette • Provinsiale Koerant • Igazethi Yesifundazwe


(Registered at the post office as a newspaper) • (As 'n nuusblad by die poskantoor geregistreer) (Irejistiwee njengephephandaba eposihhovisi)

## PIETERMARITZBURG

Vol. 13

26 SEPTEMBER 2019 26 SEPTEMBER 2019 26 KUMANDULO 2019 No. 2121

PART2 OF 2



		<b>transport</b> Department: Transport Province of KwaZulu-Nata	GAZETTE LGKZNG23-2019-SEP REGION: ALL
12.8	FROM PHOENIX WHITEHOUSE PJ LEFT TO M27 (JA PHOENIX TO VE FROM PHOENIX PASSENGERS R UP PASSENGERS STREET TAXI RA RETURN ROUTE	ICK UP POINT, PICK UP PASSENGERS IBU NGCOBO DRIVE) INTO IRELAND S RULAM (ALTERNATIVE ROUTE) TAXI RANK NO.86 PICK UP PASSENG IGHT TO INDUSTRIAL PARK PICK UP I S, LEFT TO JG CHAMPION DRIVE PICI INK IN VERULAM.	HIGHWAY PCIK UP PASSENGER, TO RANK NO.103 PICK UP PASSENGERS, RIGHT TO CONTINUE TO MT EDGECOMBE PICK UP POINT PICK UP PASSENGERS CONTINUE ON R103, TREET VERULAM AND RETURN ON THE SAME ROUTE. ERS LEFT TO PEGASUS STREET PICK UP PASSENGERS LEFT TO PHOENIX HIGHWAY PCIK UP PASSENGERS, RIGHT TO FERNHAM DRIVE PICK UP PASSENGERS, LEFT TO LENHAM DRIVE PICK ( UP PASSENGERS, LEFT TO R102 (GOPALAL HURBANS) RIGHT TO M27, LEFT RO IRELNAD
12.9	FROM PHOENIX PICK UP PASSE	NGERS RIGHT TO PHOENIX HIGHWAY	PICK UP PASSENGERS LEFT TO PANDORA STREET PICK UP PASSENGERS LEFT TO PARTHENON PICK UP PASSENGERS RIGHT TO R102, LEFT TO SIPHOSETHU ROAD, LEFT TO FLANDERS DRIVE N TO PHOENIX PLAZA TAXI RANK NO.86 IN PHOENIX PLAZA ON THE SAME ROUTE.
12.10	FROM PHOENIX PARTHENON PIC FLANDERS DRIV STREET, LEFT T RANK 39 IN DUR FROM BRAMFISI RANK 57 IN DUR FROM JULIUS N RANK 250 IN DUI	X: UP PASSENGERS, RIGHT TOPHOE (F., INTO M41, RIGHT INTO BRAMFISHE O A B XUMA STREET INTO RANK NO.: BAN HER ROAD LEFT TO GREY STREET LE BAN YERERE AVENUE RIGHT TO MARKET RBAN HER ROAD INTO DAVID WEBSTER STI	PICK UP PASSENGERS, LEFT TO PANDORA STREET PICK UP PASSENGERS, LEFT TO NIX HIGHWAY PICK UP PASSENGERS, RIGHT TO R102, LEFT TO SIPHOSETHU ROAD, LEFT TO R ROAD, LEFT TO SOLDIERS WAY LEFT TO DENNIS HURLEY STREET, LEFT TO INGCUCE 9 IN DURBAN. FT TO PRINCE EDWARD STREET TO RANK NO.39 IN DURBAN AND RETURN TO PHOENIX. ROAD RIGHT TO JOHANNES NKOSI STREET TO RANK 57 IN DURBAN AND RETURN TO PHOENIX. REET RIGHT TO JULIUS NYERERE AVENUE, RIGHT TO MARKET ROAD TAXI RANKNO.250 AND

2		<b>transport</b> Department:		GAZETTE LGKZNG23-2019-SEP
4		Transport <b>Province of KwaZulu-Natal</b>		REGION: ALL
1)	Application Nu	nber: APP0115456	2)	Gazette Number: LGKZNG23-2019-SEP
3)	Applicant: MN F ID NO. 7003085 Association: Ph		4)	Applicant Address: 28 KENTUCKY DRIVE VIRGINA DURBAN NORTH 4051
5)	Existing Licenc ID NO. NOT API	e Holder: NOT APPLICABLE PLICABLE	6)	Existing Licence Holder Address: NOT APPLICABLE
7)	Type of applica	tion: NEW OPERATING LICENCE	8)	Operating Licence Number: 1268108
9)	Vehicle Type: N	IINIBUS TAXI	10)	1 X 9-16 (SEATED) + 0 (STANDING)
11)	Region: GREAT	ER NORTH		
12.1	FROM PHOENIX PHOENIX HIGH PASSENGERS, UP PASSENGER	NAY, PICK UP PASSENGERS, RIGHT TO LONG BU LEFT TO FERNHAM DRIE, PICK UP PASSENGERS	JP PASSENGERS, LI JRY, PICK UP PASSE INTO INDUSTRIAL I NGERS RIGHT TO P	EFT TO LONGCROFT ROAD, PICK UP PASSENGERS, RIGHT TO INGERS, CROSS PHOENIX HIGHWAY TO LENHAM DRIVE PICK UP PARK DRIVE PICK UP PASSENGERS LEFT TO HUNSLET DRIVE PICK HOENIX HIGHWAY, PICK UP PASSENGERS TO HILLHEAD DRIVE
12.2	FROM PHOEMIX RIDGECRORT D PASSENGERS, CENTRE INTO F RISEGATE DRIV	RIVE PICK UP PASSENGERS, RIGHT TO LONGBL LEFT TO EASTBURY DRIVE PICK UP PASSENGEF 1103 LEFT INTO PHOENIX HIGHWAY, LEFT TO GR IE, LEFT TO STONEBRIDGE DRIVE AGAIN, RIGHT DRIVE, LEFT TO ACARA STREET, LEFT TO STON	JRRY DRIVE PICK U RS, RIGHT TO WHITE EENBURY DRIVE, LI TO GREENBURY DF	IGHT TO PHOENIX HIGHWAY PICK UP PASSENGERS, RIGHT TO PASSENGERS, LEFT TO CROFTBURY DRIVE PICK UP HOUSE SHOPPING CENTRE. FROM WHITE HOUSE SHOPPING FT TO DALEVIEW DRIVE, LEFT TO STONEBRIDGE DRIVE, LEFT TO RIVE, LEFT TO TOWER ROAD, LEFT TO CARDINAL ROAD, RIGHT TO FT TO PHOENIX HIGHWAY, RIGHT TO PANDORA INTO PHOENIX
12.3	FROM PHOENIX PASSENGERS, UP PASSENGER INDUTRIAL PAR TO CRANBROO	INTO LENHAM DRIVE PICK UP PASSENGERS, LEI 83 AND RETURN AT THE CLINIC, PICK UP PASSE K PICK UP PASSENGERS RIGHT TO PHOENIX HIK K DRIVE PICK UP PASSENGERS, RIGHT TO ROCH	TO LONGCROFT PIC FT TO WHETSTONE NGERS, LEFT TO FE GHWAY PICK UP PA KFORD DRIVE, LEFT	K UP PASSENGERS, RIGHT TO LONGBURY DRIVE PICK UP DRIVE, PICK UP PASSENGERS, LEFT TO BROOKSTONE DRIVE PICK RNHAM DRIVE PICK UP PASSENGERS, LEFT TO PHOENIX SSENGERS LEFT TO CLAYFIELD DRIVE PICK UP PASSENGERS, LEF TO REDBURY DRIVE, LEFT TO RUSTON PLACE PICK UP INTO WHITE HOUSE AND RETURN ON THE SAME ROUTE.
12.4	FROM PHOENIX RIGHT TO J G C PASSENGERS, UP PASSENGEF ROAD PICK UP ESLEEN CRESC LEFT TO WESTI RIGHT TO CHIP ON WESTHAM F RIGH TO TOTTE TO WESTHAM	HAMPION DRIVE PICK UP PASSENGERS, RIGHT LEFT TO RUEFORD AVENUE PICK UP PASSENGE 83, LEFT TO NORTHCROFT AVENUE PICK UP PAS PASSENGERS, RIGHT TO ESLEEN CRESCENT PIC IENT PICK UP PASSENGERS RIGHT TO RUFFLEE HAM DRIVE, PICK UP PASSENGERS RIGHT TO PENHAM ROAD PICK UP PASSENGERS RIGHT TO ROAD, PICK UP PASSENGERS LEFT TO HEXHAM NHAM PLACE, PICK UP PASSENGERS LEFT TO H	TO BRAISFORD AVE SRS, LEFT TO SUNF( SSENGERS LEFT TC CK UP PASSENGER: N ROAD PICK UP PA SCHAM ROAD, PICK WESTHAM ROAD F ROAD, PICK UP PAS IEXHAM, LEFT TO T PICK UP PASSENGE	SSENGERS, RIGHT TO PHATHEON STREET PICK UP PASSENGERS, INUE PICK UP PASSENGERS INTO TATFORD AVENUE PICK UP DRD AVENUE PIC UP PASSENGERS, RIGHT TO LENHAM DRIVE PICK AVELEN CRESCENT PICK UP PASSENGERS RIGHT TO NEDLEN S LEFT TO NORTHCROFT DRIVE PICK UP PASSENGERS, LEFT TO ISSENGERS RIGHT TO LENHAM DRIVE PICK UP PASSENGERS, UP PASSENGERS, LEFT TO IVERHAM ROAD, PICK UP PASSENGERS SENGERS RIGHT TO BROOKSFERN ROAD, PICK UP PASSENGERS SENGERS LEFT TO BROOKSFERN ROAD, PICK UP PASSENGERS WICKENHAM PLACE PICK UP PASSENGERS LEFT TO HEXAM, LEFT RS RIGHT TO JG CHAMPION DRIVE PICK UP PASSENGERS LEFT TO
12.5	FROM PHOENIX LEFT TO HANNA PASSENGERS, DRIVE PICK UP CANEHAVEN DI	AFORD DRIVE PICK UP PASSENGERS, RIGHT TO LEFT TO PALMVIEW DRIVE PICK UP PASSENGER PASSENGERS LEFT TO PALMVIEW DRIVE PICK (	IOAD PICK UP PASS CANEHAVEN DRIVE IS, RIGHT TO TRENA JP PASSENGERS RI RD DRIVE PICK UP F	ENGERS, RIGHT TO PHOENIX HIGHWAY PICK UP PASSENGERS, PICK UP PASSENGERS, RIGHT TO JG CHAMPION DRIVE PICK UP INCE PARK DRIVE PICK UP PASSENGERS, LEFT TO CENTRAL PARK GHT TO JG CHAMPION DRIVE PICK UP PASSENGERS, LEFT TO PASSENGERS RIGHT TO PHOENIX HIGHWAY PICK UP RANK NO.86 IN PHOENIX PLAZA.
12.6	KZPRERC2759643 - TERRANCE MANOR ROUTE UNTI 15, 19, 20, 23 AND 24 FROM PHOENIX PLAZA RANK NO.86 PICK UP PASSENGERS, RIGHT TO PANDORA ROAD PICK UP PASSENGERS RIGHT TO PHARTHENON STREET PICK UP PASSENGERS RIGHT TO CHARTFORD DRIVE PICK UP PASSENGERS, RIGHT TO CHARTFORD DRIVE PICK UP PASSENGERS, LEFT TO SUNFORD DRIVE PICK UP PASSENGERS, RIGHT TO ALLENFORD DRIVE PICK UP PASSENGERS, LEFT TO DIPSIDE ROAD PICK UP PASSENGERS, LEFT TO HANNAFORD DRIVE PICK UP PASSENGERS, LEFT TO CANEHAVEN DRIVE PICK UP PASSENGERS, INTO BROOKDALE DRIVE PICK UP PASSENGERS, LEFT TO CARDHAM DRIVE PICK UP PASSENGERS, RIGHT TO CENTRAL PARK DRIVE PICK UP PASSENGERS, RIGHT TOPALMVIEW DRIVE PICK UP PASSENGERS TO TENANCE PARK DRIVE PICK UP PASSENGERS, RIGHT TO CENTRAL PARK DRIVE PICKUP PASSENGERS, RIGHT TOPALMVIEW DRIVE PICKUP PASSENGERS, RIGHT TO CRESTBROOK DRIVE PICK UP PASSENGERS, LEFT TO BROOKDALE DRIVE PICK UP PASSENGERS TO CANEHAVEN DRIVE PICK UP PASSENGERS, RIGHT TO CRESTBROOK DRIVE PICK UP PASSENGERS, RIGHT TOPALMVIEW DRIVE PICKUP PASSENGERS, RIGHT TO CRESTBROOK DRIVE PICK UP PASSENGERS, LEFT TO BROOKDALE DRIVE PICK UP PASSENGERS TO CANEHAVEN DRIVE PICK UP PASSENGERS, RIGHT TO HANNAFORD DRIVE PICK UP PASSENGERS, RIGHT TO PHOENIX HIGHWAY, PICK UP PASSENGERS, LEFT TO LONGCROFT, RIGHT TO PANDORA STREET TO PHOENIX TAXI RANK NO.86 IN PHOENIX PLAZA.			
12.7	FROM PHOENIX HIGHWAY PICK RUDMORE DRIV PASSENGERS, PICK UP PASSE HANNAFORD D	UP PASSENGERS, LEFT TO STANMORE DRIVE P /E PICK UP PASSENGERS, LEFT TO FORESTHAV LEFT TO JG CHAMPION PICK UP PASSENGERS, I NGERS, LEFT TO CANEHAVEN DRIVE PICK UP P.	ICK UP PASSENGER EN DRIVE PICK UP R LEFT TO CANEHAVE ASSENGERS, LEFT	TO PARTHENON PICK UP PASSENGERS, RIGHT TO PHOENIX IS, LEFT TO GROVE END DRIVE PICK UP PASSENGERS, LEFT TO PASSENGERS, RIGHT TO VIEWHAVEN DRIVE PICK UP N DRIVE PICK UP PASSENGERS, LEFT TO FOREST HAVEN DRIVE TO FOREST HAVEN DRIVE PICK UP PASSENGERS, RIGHT TO PASSENGERS, LEFT TO LONGCROFT, RIGHT TO PANDORA ROAD

		<b>transport</b> Department: Transport Province of KwaZulu-Nata	GAZETTE LGKZNG23-2019-SEP REGION: ALL
12.8	FROM PHOENIX WHITEHOUSE PI LEFT TO M27 (JA PHOENIX TO VE FROM PHOENIX PASSENGERS R UP PASSENGER STREET TAXI RA RETURN ROUTE	CK UP POINT, PICK UP PASSENGERS IBU NGCOBO DRIVE) INTO IRELAND S RULAM (ALTERNATIVE ROUTE) TAXI RANK NO.86 PICK UP PASSENGI IGHT TO INDUSTRIAL PARK PICK UP F S, LEFT TO JG CHAMPION DRIVE PICK INK IN VERULAM. STREET TAXI RANK IN VERULAM, INT	HIGHWAY PCIK UP PASSENGER, TO RANK NO. 103 PICK UP PASSENGERS, RIGHT TO CONTINUE TO MT EDGECOMBE PICK UP POINT PICK UP PASSENGERS CONTINUE ON R103, TREET VERULAM AND RETURN ON THE SAME ROUTE. ERS LEFT TO PEGASUS STREET PICK UP PASSENGERS LEFT TO PHOENIX HIGHWAY PCIK UP ASSENGERS, RIGHT TO FERNHAM DRIVE PICK UP PASSENGERS, LEFT TO LENHAM DRIVE PICK UP PASSENGERS, LEFT TO R102 (GOPALAL HURBANS) RIGHT TO M27, LEFT RO IRELNAD
12.9	FROM PHOENIX PICK UP PASSE	<b>IGERS RIGHT TO PHOENIX HIGHWAY</b>	PICK UP PASSENGERS LEFT TO PANDORA STREET PICK UP PASSENGERS LEFT TO PARTHENON PICK UP PASSENGERS RIGHT TO R102, LEFT TO SIPHOSETHU ROAD, LEFT TO FLANDERS DRIVE N TO PHOENIX PLAZA TAXI RANK NO.86 IN PHOENIX PLAZA ON THE SAME ROUTE.
12.10	FROM PHOENIX PARTHENON PIC FLANDERS DRIV STREET, LEFT T RANK 39 IN DUR FROM BRAMFISI RANK 57 IN DUR FROM JULIUS N RANK 250 IN DUI	X: UP PASSENGERS, RIGHT TOPHOE! E, INTO M41, RIGHT INTO BRAMFISHE O A B XUMA STREET INTO RANK NO.7 BAN HER ROAD LEFT TO GREY STREET LE BAN YERERE AVENUE RIGHT TO MARKET RBAN HER ROAD INTO DAVID WEBSTER STF	PICK UP PASSENGERS, LEFT TO PANDORA STREET PICK UP PASSENGERS, LEFT TO NX HIGHWAY PICK UP PASSENGERS, RIGHT TO R102, LEFT TO SIPHOSETHU ROAD, LEFT TO R ROAD, LEFT TO SOLDIERS WAY LEFT TO DENNIS HURLEY STREET, LEFT TO INGCUCE 9 IN DURBAN. FT TO PRINCE EDWARD STREET TO RANK NO.39 IN DURBAN AND RETURN TO PHOENIX. ROAD RIGHT TO JOHANNES NKOSI STREET TO RANK 57 IN DURBAN AND RETURN TO PHOENIX. REET RIGHT TO JULIUS NYERERE AVENUE, RIGHT TO MARKET ROAD TAXI RANKNO.250 AND

	transport Department: Transport		GAZETTE LGKZNG23-2019-SEP
4	Province of KwaZulu-Natal		REGION: ALL
1)	Application Number: APP0115466	2)	Gazette Number: LGKZNG23-2019-SEP
3)	Applicant: JA MSIMANGA ID NO. 4609155327087	4)	Applicant Address: G607 NTUZUMA T/SHIP
	Association: NTUZUMA TAXI ASSOCIATION		4360
5)	Existing Licence Holder: NOT APPLICABLE ID NO. NOT APPLICABLE	6)	Existing Licence Holder Address: NOT APPLICABLE
7)	Type of application: NEW OPERATING LICENCE	8)	Operating Licence Number: LKNKZN017700
9)	Vehicle Type: MINIBUS TAXI	10)	1 X 9-16 (SEATED) + 0 (STANDING)
11)	Region: GREATER NORTH		
12.1	2206MY21004R00049295 - NTUZUMA TO DURBAN FROM ITHENDELE DRIVE TAXI RANK NEAR KWANOZAZA SHOPPING RIGHT INTO KWAMASHU HIGHWAY (M25) INTO NORTH COAST ROA RANK OR RIGHT INTO LEOPOLD STREET RIGHT INTO WARWICK AV FROM ITHENDELE DRIVE TAXI RANK NEAR KWANOZAZA SHOPPING	D INTO UMGENI I 'ENUE INTO CEN'	ROAD (PROCEED TO SOLDIER'S WAY AND TO SOLDIER'S WAY TAXI TENARY ROAD AND PROCEED TO CENTENARY ROAD TAXI RANK.
	ROUTES 1 TO 4 ABOVE INTO KWAMASHU HIGHWAY(M25) RIGHT IN NORTH COAST ROAD AND PROCEED TO THE END POINTS AS IN 1. FROM THE STATING POINT IN 1.1 ABOVE INTO KWAMASHU HIGHW.	TO THE N2 LEFT 1 ABOVE. AY (M25 RIGHT IN	INTO INANDA ROAD (M21) INTO SEA COW LAKE ROAD RIGHT INTO
	UMGENI ROAD (M19) ALONG UMGENI ROAD AND PROCEED TO THE FROM THE STARTING POINT IN 1.1 ABOVE INTO KWAMASHU HIGHV OLD DUTCH ROAD (LEFT INTO CENTENARY ROAD AND PROCEED T WAY AND PROCEED TO SOLDIER'S WAY TAXI RANK.	WAY RIGHT INTO	THE N2 ALONG THE N2 LEFT INTO THE N3 ALONG THE N3 INTO
	FROM THE STARTING POINT IN 1.1 ABOVE INTO KWAMASHU HIGHV ROAD RIGHT INTO BRICKHILL ROAD INTO POINT ROAD RIGHT INTO INTO SOLDIER'S WAY RIGHT INTO QUEEN STREET RIGHT INTO FIE STREET RIGHT INTO WARWICK AVENUE INTO CENTENARY ROAD A	) BAY TERRACE F LD STREET AND	RIGHT INTO STANGER STREET LEFT INTO ORDNANCE ROAD LEFT PROCEED TO SOLDIER'S WAY TAXI RANK OR INTO LEOPOLD
12.2	2206MY2206RK00049296 - NTUZUMA TO PINETOWN		
	FROM THE STARTING POINT ON ITHENDELE DRIVE NEAR KWANOZ WITHIN NTUZUMA TOWNSHIP ALONG ITHENDELE DRIVE LEFT INTO INTO THE N2 ALONG THE N2 LEFT INTO INANDA ROAD (M21) OFF R MAIN ROAD LEFT INTO MOODIE STREET RIGHT INTO HILL STREET AND	ONTUZUMA ACCE AMP RIGHT INTO	EDD ROAD RIGHT INTO KWAMASHU HIGHWAY (M25) TURN RIGHT UMGENI ROAD (M19) INTO ST JOHNS AVENUE RIGHT INTO OLD
	FROM THE STARTING POINT ABOVE ALONG THE ROUTES INDICATI INTO OLD MAIN ROAD RIGHT INTO MOODIE STREET RIGHT INTO HI AND		
	FROM THE STARTING POINT ABOVE ALONG THE ROUTES INDICATI VOLEK ROAD LEFT INTO SHEPSTONE ROAD LEFT INTO REGENT ST ESCOM ROAD RIGHT INTO OLD MAIN ROAD RIGHT INTO TRAFFORU LEFT INTO MALCOLM ROAD LEFT INTO ALBERT ROAD LEFT INTO A INTO HILL STREET AND PROCEED TO THE TAXI RANK ON HILL STR	FREET RIGHT INT D ROAD LEFT INT LEXANDER ROAL	O CHELSEA AVENUE LEFT INTO CHELSEA AVENUE LEFT INTO O HILLCLIMB ROAD LEFT INTO KYALAMI ROAD INTO CIRCUIT ROAD
12.3	2206MY2206U200049297 - NTUZUMA TO VERULAM		
	FROM THE STARTING POINT (ITHENDELE DRIVE TAXI RANK) NEAR WITHIN NTUZUMA TOWNSHIP ALONG ITHENDELE DRIVE LEFT INTO M25 LEFT INTO R102 PASS WHITE HOUSE SHOPPING CENTRE ALO AN APPROVED TAXI RANK ON IRELAND STREET.	NTUZUMA ACCE	SS ROAD RIGHT INTO KWAMASHU HIGHWAY (M25) ALONG THE
	ALTERNATIVE ROUTE ALONG THE SAME ROUTE ABOVE INTO NTUZUMA ACCESS ROAD IN PROCEED TO VERULAM AS PER THE ABOVE ROUTE.	NTO INDUSTRIAL	PARK ROAD LEFT INTO PHOENIX HIGHWAY LEFT INTO R102 AND
	RESTRICTION: NO PICKING UP OF PASSENGERS ON PHOENIX HIGH	HWAY.	
12.4	21004R2206MY00049299 - DURBAN TO NTUZUMA		
	FROM SOLDIER'S WAY TAXI RANK RIGHT INTO FIELD STREET INTO HIGHWAY (M25) LEFT INTO NTUZUMA ACCESS ROAD ALONG NTUZ ALONG ANY OF THE INNER CIRLE ROUTES WITHIN NTUZUMA.	ALBERT STREET UMA ACCESS RC	I INTO UMGENI ROAD INTO NORTH COAST ROAD INTO KWAMASHU AD RIGHT INTO ITHENDELE DRIVE AND PROCEED TO NTUZUMA
	FROM CENTENARY ROAD TAXI RANK RIGHT INTO MARKET ROAD L NORTH COAST ROAD INTO KWAMASHU HIGHWAY (M25) AND PROC		
	FROM SOLDIER'S WAY TAXI RANK RIGHT INTO FIELD STREET LEFT TAXI RANK RIGHT INTO MARKET ROAD RIGHT INTO LEOPOLD STRE LEFT INTO KWAMASHU HIGHWAY (M25) AND PROCEED TO THE EN	EET INTO CANON	GATE ROAD INTO THE WESTERN FREEWAY (N3) INTO THE N2

	transp Department Transport Province of			GAZETTE LGKZNG23-2019-SEP REGION: ALL
1)	Application Number: APP01154	69	2)	Gazette Number: LGKZNG23-2019-SEP
3)	Applicant: R GOVENDER ID NO. 6007075216084 Association: PHOENIX TAXI AS	SOCIATION	4)	Applicant Address: 9 RAGLEN PLACE LENHAM PHOENIX
5)	Existing Licence Holder: NOT A ID NO. NOT APPLICABLE	PPLICABLE	6)	4068 Existing Licence Holder Address: NOT APPLICABLE
7)	Type of application: NEW OPER	ATING LICENCE	8)	Operating Licence Number: 1267627
9)	Vehicle Type: MINIBUS		10)	1 X 15 (SEATED) + 0 (STANDING)
11)	Region: GREATER NORTH			
12.1	FROM PHOENIX TAXI RANK NO.80 PHOENIX HIGHWAY, PICK UP PAS PASSENGERS, LEFT TO FERNHAI UP PASSENGERS, RIGHT TO ABE	SENGERS, RIGHT TO LONG BURY, M DRIE, PICK UP PASSENGERS INT	ASSENGERS, LE , PICK UP PASSE O INDUSTRIAL P RS RIGHT TO PH	FT TO LONGCROFT ROAD, PICK UP PASSENGERS, RIGHT TO NGERS, CROSS PHOENIX HIGHWAY TO LENHAM DRIVE PICK UP ARK DRIVE PICK UP PASSENGERS LEFT TO HUNSLET DRIVE PICK IOENIX HIGHWAY, PICK UP PASSENGERS TO HILLHEAD DRIVE
12.2	RIDGECRORT DRIVE PICK UP PA PASSENGERS, LEFT TO EASTBUI CENTRE INTO R103 LEFT INTO PI RISEGATE DRIVE, LEFT TO STON	6, LEFT TO LONGCROFT PICK UP P SSENGERS, RIGHT TO LONGBURR', RY DRIVE PICK UP PASSENGERS, F IOENIX HIGHWAY, LEFT TO GREEN EBRIDGE DRIVE AGAIN, RIGHT TO	Y DRIVE PICK UP RIGHT TO WHITE IBURY DRIVE, LE GREENBURY DR	GHT TO PHOENIX HIGHWAY PICK UP PASSENGERS, RIGHT TO PASSENGERS, LEFT TO CROFTBURY DRIVE PICK UP HOUSE SHOPPING CENTRE. FROM WHITE HOUSE SHOPPING FT TO DALEVIEW DRIVE, LEFT TO STONEBRIDGE DRIVE, LEFT TO IVE, LEFT TO TOWER ROAD, LEFT TO CARDINAL ROAD, RIGHT TO TT O PHOENIX HIGHWAY, RIGHT TO PANDORA INTO PHOENIX
12.3	FROM PHOENIX TAXI RANK NO. 8 PASSENGERS, INTO LENHAM DR UP PASSENGERS AND RETURN A INDUTRIAL PARK PICK UP PASSE TO CRANBROOK DRIVE PICK UP	IVE PICK UP PASSENGERS, LEFT T IT THE CLINIC, PICK UP PASSENGE NGERS RIGHT TO PHOENIX HIGHW PASSENGERS, RIGHT TO ROCKFOI	ONGCROFT PICK O WHETSTONE I ERS, LEFT TO FEF VAY PICK UP PAS RD DRIVE, LEFT	K UP PASSENGERS, RIGHT TO LONGBURY DRIVE PICK UP DRIVE, PICK UP PASSENGERS, LEFT TO BROOKSTONE DRIVE PICK RNHAM DRIVE PICK UP PASSENGERS, LEFT TO PHOENIX SENGERS LEFT TO CLAYFIELD DRIVE PICK UP PASSENGERS, LEF TO REDBURY DRIVE, LEFT TO RUSTON PLACE PICK UP INTO WHITE HOUSE AND RETURN ON THE SAME ROUTE.
12.4	RIGHT TO J G CHAMPION DRIVE PASSENGERS, LEFT TO NUEFOR UP PASSENGERS, LEFT TO NORT ROAD PICK UP PASSENGERS, RI ESLEEN CRESCENT PICK UP PA RIGHT TO CHIPPENHAM ROAD PI ON WESTHAM ROAD, PICK UP PA RIGH TO TOTTENHAM PLACE, PIC TO WESTHAM ROAD PICK UP PA	K NO.86, RIGHT TO PANDORA STRI PICK UP PASSENGERS, RIGHT TO E D AVENUE PICK UP PASSENGERS, 'HCROFT AVENUE PICK UP PASSEI GHT TO ESLEEN CRESCENT PICK L SENGERS RIGHT TO RUFFLEEN R SSENGERS RIGHT TO HEXHAM RO CK UP PASSENGERS RIGHT TO WE SSENGERS LEFT TO HEXHAM ROA XK UP PASSENGERS LEFT TO HEXH	BRAISFORD AVE LEFT TO SUNFO NGERS LEFT TO JP PASSENGERS OAD PICK UP PAS DAD, PICK UP PAS ESTHAM ROAD PI AD, PICK UP PASS HAM, LEFT TO TW K UP PASSENGEF	SSENGERS, RIGHT TO PHATHEON STREET PICK UP PASSENGERS, NUE PICK UP PASSENGERS INTO TATFORD AVENUE PICK UP IRD AVENUE PIC UP PASSENGERS, RIGHT TO LENHAM DRIVE PICK AVELEN CRESCENT PICK UP PASSENGERS RIGHT TO NEDLEN SLEFT TO NORTHCROFT DRIVE PICK UP PASSENGERS, LEFT TO SSENGERS RIGHT TO LENHAM DRIVE PICK UP PASSENGERS, LEF SSENGERS, LEFT TO IVERHAM ROAD, PICK UP PASSENGERS ICK UP PASSENGERS AND TURN BACK AT KWAMAMBA STORES SENGERS LEFT TO BROOKSFERN ROAD, PICK UP PASSENGERS VICKENHAM PLACE PICK UP PASSENGERS LEFT TO HEXAM, LEFT SS RIGHT TO JC CHAMPION DRIVE PICK UP PASSENGERS LEFT TO
12.5	FROM PHOENIX PLAZA TAXI RAN LEFT TO HANNAFORD DRIVE PIC PASSENGERS, LEFT TO PALMVIE DRIVE PICK UP PASSENGERS LE CANEHAVEN DRIVE PICK UP PAS	K UP PASSENGERS, RIGHT TO CAN W DRIVE PICK UP PASSENGERS, F FT TO PALMVIEW DRIVE PICK UP P	D PICK UP PASSE NEHAVEN DRIVE RIGHT TO TRENAL PASSENGERS RIG DRIVE PICK UP PA	ENGERS, RIGHT TO PHOENIX HIGHWAY PICK UP PASSENGERS, PICK UP PASSENGERS, RIGHT TO JG CHAMPION DRIVE PICK UP NCE PARK DRIVE PICK UP PASSENGERS, LEFT TO CENTRAL PARK JHT TO JG CHAMPION DRIVE PICK UP PASSENGERS, LEFT TO ASSENGERS RIGHT TO PHOENIX HIGHWAY PICK UP RANK NO.36 IN PHOENIX PLAZA.
12.6	FROM PHOENIX PLAZA RANK NO UP PASSENGERS RIGHT TO CHA DRIVE PICK UP PASSENGERS, RI HANNAFORD DRIVE PICK UP PAS LEFT TO CARDHAM DRIVE AND R TO TENANCE PARK DRIVE PICK L PASSENGERS, RIGHT TO PICK UP PASSENGERS, RIGHT TO	RTFORD DRIVE PCICK UP PASSEN GHT TO ALLENFORD DRIVE PICK U SENGERS, LEFT TO CANEHAVEN D ETURN ON CARDHAM DRIVE TO JO JP PASSENGERS, RIGHT TO CENTF SROOK DRIVE PICK UP PASSENGE	TO PANDORA RC GERS, RIGHT TO JP PASSENGERS, DRIVE PICK UP P/ DIN CRESTBROOI RAL PARK DRIVE RS, LEFT TO BRC SENGERS, RIGH	DAD PICK UP PASSENGERS RIGHT TO PHARTHENON STREET PICK CHARTFORD DRIVE PICK UP PASSENGERS, LEFT TO SUNFORD , LEFT TO DIPSIDE ROAD PICK UP PASSENGERS, LEFT TO ASSENGERS, INTO BROOKDALE DRIVE PICKUP PASSENGERS , K DRIVE, LEFT TO PALMVIEW DRIVE PICKUP PASSENGERS LEFT PICKUP PASSENGERS, RIGHT TOPALMVIEW DRIVE PICKUP DOKDALE DRIVE PICK UP PASSENGERS TO CANEHAVEN DRIVE T TO PHOENIX HIGHWAY, PICK UP PASSENGERS, LEFT TO NIX PLAZA.
12.7	HIGHWAY PICK UP PASSENGERS RUDMORE DRIVE PICK UP PASSE PASSENGERS, LEFT TO JG CHAM PICK UP PASSENGERS, LEFT TO	S ÎN PHOENIX PLAZA, PICK UP PAS: , LEFT TO STAMMORE DRIVE PICK NGERS, LEFT TO FORESTHAVEN I IPION PICK UP PASSENGERS, LEFT CANEHAVEN DRIVE PICK UP PASS SENGERS, RIGHT TO PHOENIX HIC	UP PASSENGER DRIVE PICK UP P T TO CANEHAVEN ENGERS, LEFT T	TO PARTHENON PICK UP PASSENGERS, RIGHT TO PHOENIX S, LEFT TO GROVE END DRIVE PICK UP PASSENGERS, LEFT TO ASSENGERS, RIGHT TO VIEWHAVEN DRIVE PICK UP N DRIVE PICK UP PASSENGERS, LEFT TO FOREST HAVEN DRIVE O FOREST HAVEN DRIVE PICK UP PASSENGERS, RIGHT TO PASSENGERS, LEFT TO LONGCROFT, RIGHT TO PANDORA ROAD

transport GAZETTE Department: LGKZNG23-2019-SEP Transport **REGION: ALL** Province of KwaZulu-Natal KZPRERC2759741 - PHOENIX TO VERULAM FROM PHOENIX PLAZA TAXI RANK NO.86 TOPHOENIX HIGHWAY PCIK UP PASSENGER, TO RANK NO.103 PICK UP PASSENGERS, RIGHT TO WHITEHOUSE PICK UP POINT, PICK UP PASSENGERS CONTINUE TO MT EDGECOMBE PICK UP POINT PICK UP PASSENGERS CONTINUE ON R103, LEFT TO M27 (JABU NGCOBO DRIVE) INTO IRELAND STREET VERULAM AND RETURN ON THE SAME ROUTE. 12.8 PHOENIX TO VERULAM (ALTERNATIVE ROUTE) FROM PHOENIX TAXI RANK NO.86 PICK UP PASSENGERS LEFT TO PEGASUS STREET PICK UP PASSENGERS LEFT TO PHOENIX HIGHWAY PCIK UP PASSENGERS RIGHT TO INDUSTRIAL PARK PICK UP PASSENGERS, RIGHT TO FERNHAM DRIVE PICK UP PASSENGERS, LEFT TO LENHAM DRIVE PICK UP PASSENGERS, LEFT TO JG CHAMPION DRIVE PICK UP PASSENGERS, LEFT TO R102 (GOPALAL HURBANS) RIGHT TO M27, LEFT RO IRELNAD STREET TAXI RANK IN VERULAM. FROM IRELAND STREET TAXI RANK IN VERULAM, INTO M27 (JABU NGCOBO) RIGHT TO OLD MAIN ROAD, RIGHT TO PHOENIX PLAZA TAXI RANK IN PHOENIX PLAZA. KZPRERC2759790 - PHOENIX TO MT EDGECOMBE FROM PHOENIX TAXI RANK NO.86 IN PHOENIX PLAZA PICK UP PASSENGERS LEFT TO PANDORA STREET PICK UP PASSENGERS LEFT TO PARTHENON PICK UP PASSENGERS RIGHT TO PHOENIX HIGHWAY PICK UP PASSENGERS RIGHT TO RI02, LEFT TO SIPHOSETHU ROAD, LEFT TO FLANDERS DRIVE TO FLANDERS MALL IN MT. EDGECOMBE AND RETURN TO PHOENIX PLAZA TAXI RANK NO.86 IN PHOENIX PLAZA ON THE SAME ROUTE. 12.9 KZPRERC2759839 - PHOENIX TO DURBAN FROM PHOENIX TAXI RANK NO.86 IN PHOENIX PLAZA PICK UP PASSENGERS, LEFT TO PANDORA STREET PICK UP PASSENGERS, LEFT TO PARTHENON PICK UP PASSENGERS, RIGHT TOPHOENIX HIGHWAY PICK UP PASSENGERS, RIGHT TO R102, LEFT TO SIPHOSETHU ROAD, LEFT TO FLANDERS DRIVE, INTO M41, RIGHT INTO BRAMFISHER ROAD, LEFT TO SOLDIERS WAY LEFT TO DENNIS HURLEY STREET, LEFT TO INGCUCE STREET, LEFT TO A B XUMA STREET INTO RANK NO.79 IN DURBAN. RANK 39 IN DURBAN 12.10 FROM BRAMFISHER ROAD LEFT TO GREY STREET LEFT TO PRINCE EDWARD STREET TO RANK NO.39 IN DURBAN AND RETURN TO PHOENIX. RANK 57 IN DURBAN FROM JULIUS NYERERE AVENUE RIGHT TO MARKET ROAD RIGHT TO JOHANNES NKOSI STREET TO RANK 57 IN DURBAN AND RETURN TO PHOENIX. RANK 250 IN DURBAN FROM BRAMFISHER ROAD INTO DAVID WEBSTER STREET RIGHT TO JULIUS NYERERE AVENUE, RIGHT TO MARKET ROAD TAXI RANKNO.250 AND RETURN TO PHOENIX

	trans Departme Transport Province	ent:		GAZETTE LGKZNG23-2019-SEP REGION: ALL
1)	Application Number: APP011	5473	2)	Gazette Number: LGKZNG23-2019-SEP
3)	Applicant: B HADEBE ID NO. 5301275671086 Association: NOT AVAILABLE	:	4)	Applicant Address: PO BOX 2351 EMONDLO KWAZULU-NATAL
				3100
5)	Existing Licence Holder: NO ID NO. NOT APPLICABLE	APPLICABLE	6)	Existing Licence Holder Address: NOT APPLICABLE
7)	Type of application: NEW OP	ERATING LICENCE	8)	Operating Licence Number: NOTAVAILABLE
9)	Vehicle Type: OTHER		10)	1 X 0 (SEATED)
11)	Region: UTHUKELA			
12.1	EMONDLO GOBINSIMBI STREE STARTING POINT AT EMONDLÓ. TURN LEFT NEXT TO ZENZELE CHILDREN AT BLOCK 1625, TH RIGHT TO NHLEKA STREET PIÓ BLOCK B701 THEN TURN LEFT THEN TURN LEFT TO SENS ST CHILDREN NEXT TO LIBRARY/ DISTRICT TAXI OWNERS ASSO ROAD THEN TURN LEFT TO R3 LEAVE ONE CHILD ALONG HLÓ AVENUE FIVE CHILDREN AT PI	STORE TO UMQABULO STREET GO EN GO STRAGHT AND TURN LEFT O' X TWO CHILDREN AT BLOCK 714 AN TO MAVIS KUNENE STREET THE TUI REET PICK TWO CHILDREN AT BLOC T BLOCK B1898 THE KEEP STRAGH CIATION OFFICE AT BLOCK B2312 AI 3 DUNDEE ROAD THEN TURN RIGHT BANE STREET TURN LEFT TO REPU XIELAND CONTINUE TO GO DROP OI	R CHILDREN NEX STRAGHT ON M N TEACHERS STF 10 727 THEN TUR RN RIGHT TO ON K B1038 THE GO T TO JOIN GOBIN LONG GOBINSIME TO LAKESIDE H/ IBLIC AND DROP ( F 12 CHILDREN /	T TO POLICE STATION AT B14 & 177 THEN GO STRAIGHT AND DABULO STREET NEXT TO TAKE IT EASY STORE PICK TWO EET AND PICK FOUR CHULDREN AT B467 AND 458 THEN TURN N RIGHT TO MDANSANE STREET OPCK FOUR CHILDREN AT MNGOMA STREET BLOCK B1077 CONTINUE GOING STRAGHT STRAIGHT AND JOIN MQABULO STREET THEN PICK FOUR SIMBI STREET AND PICK FOUR CHILDREN NEXT TO MONDLO & IS STREET TURN LEFT TO P463 THEN TURN LEFT TO R34 MELMOTH BOUR SCHOOL LEAVE EIGHT CHILDREN NEXT TO MONDLO & TF EIGHT CHILDREN AT LADYBIRD AND JOYLAND CRECH AFTER AT VRYHEID JUNIOR THEN JUMP TO AVENUE AFTER AVENUE DROF URN LEFT TO PGENEN STREET THEN TURN LEFT TO PRESIDENT

	Departi Transp			GAZETTE LGKZNG23-2019-SEP REGION: ALL
1)	Application Number: APP	115474	2)	Gazette Number: LGKZNG23-2019-SEP
3)	Applicant: SING SING ID NO. 6904225032082 Association: PHOENIX TA	KI ASSOCIATION	4)	Applicant Address: PO BOX556 MOUNT EDGECOMBE 4300
5)	Existing Licence Holder: N ID NO. NOT APPLICABLE	OT APPLICABLE	6)	Existing Licence Holder Address: NOT APPLICABLE
7)	Type of application: NEW	OPERATING LICENCE	8)	Operating Licence Number: 1267651
9)	Vehicle Type: MINIBUS TA	XI	10)	1 X 9-16 (SEATED) + 0 (STANDING)
11)	Region: GREATER NORTH			
12.1	FROM PHOENIX TAXI RANK PHOENIX HIGHWAY, PICK U PASSENGERS, LEFT TO FE UP PASSENGERS, RIGHT T	P PASSENGERS, RIGHT TO LONG BURY, PIO RNHAM DRIE, PICK UP PASSENGERS INTO II	ck up paśse Ndustrial f Right to pi	EFT TO LONGCROFT ROAD, PICK UP PASSENGERS, RIGHT TO ENGERS, CROSS PHOENIX HIGHWAY TO LENHAM DRIVE PICK UP PARK DRIVE PICK UP PASSENGERS LEFT TO HUNSLET DRIVE PICK HOENIX HIGHWAY, PICK UP PASSENGERS TO HILLHEAD DRIVE
12.2	KZPRERC2759447 - INNER CIRCLE UNIT 1, 2, 3, 4, 7 AND 8 FROM PHOEMIX TAXI RANK NO.86, LEFT TO LONGCROFT PICK UP PASSENGERS, RIGHT TO PHOENIX HIGHWAY PICK UP PASSENGERS, RIGHT TO RIDGECRORT DRIVE PICK UP PASSENGERS, RIGHT TO LONGBURRY DRIVE PICK UP PASSENGERS, LEFT TO CROFTBURY DRIVE PICK UP PASSENGERS, LEFT TO EASTBURY DRIVE PICK UP PASSENGERS, RIGHT TO WHITE HOUSE SHOPPING CENTRE. FROM WHITE HOUSE SHOPPING CENTRE INTO R103 LEFT INTO PHOENIX HIGHWAY, LEFT TO GREENBURY DRIVE, LEFT TO DALEVIEW DRIVE, LEFT TO STONEBRIDGE DRIVE, LEFT TO RISEGATE DRIVE, LEFT TO STONEBRIDGE DRIVE AGAIN, RIGHT TO GREENBURY DRIVE, LEFT TO TOWER ROAD, LEFT TO CARDINAL ROAD, RIGHT TO STONEBRIDGE DRIVE, LEFT TO ACARA STREET, LEFT TO STONEBRIDGE DRIVE, LEFT TO PHOENIX HIGHWAY, RIGHT TO PANDORA INTO PHOENIX PLAZA TAXI RANK NO.86.			
12.3	KZPRERC2759496 - INNER CIRCLE UNIT 1, 2, 3, 4, 5, 6, 7, 8, 9, 10, 11, 12 AND 13 FROM PHOENIX TAXI RANK NO. 86 TO PANDORA ROAD, RIGHT TO LONGCROFT PICK UP PASSENGERS, RIGHT TO LONGBURY DRIVE PICK UP PASSENGERS, INTO LENHAM DRIVE PICK UP PASSENGERS, LEFT TO WHETSTONE DRIVE, PICK UP PASSENGERS, LEFT TO BROOKSTONE DRIVE PICK UP PASSENGERS AND RETURN AT THE CLINIC, PICK UP PASSENGERS, LEFT TO FERNHAM DRIVE PICK UP PASSENGERS, LEFT TO PHOENIX INDUTRIAL PARK PICK UP PASSENGERS RIGHT TO PHOENIX HIGHWAY PICK UP PASSENGERS LEFT TO CLAYFIELD DRIVE PICK UP PASSENGERS, LEFT TO CRANBROOK DRIVE PICK UP PASSENGERS, RIGHT TO ROCKFORD DRIVE, LEFT TO REDBURY DRIVE, LEFT TO RUSTON PLACE PICK UP PASSENGERS, LEFT TO PHOENIX HIGHWAY PICK UP PASSENGERS, RIGHT TO ROBURY DRIVE, LEFT TO RUSTON PLACE PICK UP PASSENGERS, LEFT TO PHOENIX HIGHWAY PICK UP PASSENGERS, RIGHT TO ROBURY DRIVE, LEFT TO RUSTON PLACE PICK UP PASSENGERS, LEFT TO PHOENIX HIGHWAY PICK UP PASSENGERS, RIGHT TO ROBURY DRIVE, LEFT TO RUSTON PLACE PICK UP PASSENGERS, LEFT TO PHOENIX HIGHWAY PICK UP PASSENGERS, RIGHT TO ROBURY DRIVE, LEFT TO RUSTON PLACE PICK UP PASSENGERS, LEFT TO PHOENIX HIGHWAY PICK UP PASSENGERS, RIGHT TO ROBURY DRIVE, LEFT TO RUSTON PLACE PICK UP PASSENGERS, LEFT TO PHOENIX HIGHWAY PICK UP PASSENGERS, RIGHT TO ROBURY DRIVE, LEFT TO RUSTON PLACE PICK UP			
12.4	KZPRERC2759545 - INNER CIRCLE UNTI 13, 14, 15 AND 16 FROM PHOENIX PLAZA TAXI RANK NO.86, RIGHT TO PANDORA STREET PICK UP PASSENGERS, RIGHT TO PHATHEON STREET PICK UP PASSENGERS, RIGHT TO J G CHAMPION DRIVE PICK UP PASSENGERS, RIGHT TO BRAISFORD AVENUE PICK UP PASSENGERS INTO TATFORD AVENUE PICK UP PASSENGERS, LEFT TO NUEFORD AVENUE PICK UP PASSENGERS, LEFT TO SUNFORD AVENUE PIC UP PASSENGERS, RIGHT TO LENHAM DRIVE PICK UP PASSENGERS, LEFT TO NORTHCROFT AVENUE PICK UP PASSENGERS LEFT TO SUNFORD AVENUE PIC UP PASSENGERS, RIGHT TO LENHAM DRIVE PICK UP PASSENGERS, LEFT TO NORTHCROFT AVENUE PICK UP PASSENGERS LEFT TO AVELEN CRESCENT PICK UP PASSENGERS, RIGHT TO NORTHCROFT ROAD PICK UP PASSENGERS, RIGHT TO SULFEN CRESCENT PICK UP PASSENGERS RIGHT TO NORTHCROFT DRIVE PICK UP PASSENGERS, LEFT TO ESLEEN CRESCENT PICK UP PASSENGERS RIGHT TO AUFLIEEN ROAD PICK UP PASSENGERS RIGHT TO LENHAM DRIVE PICK UP PASSENGERS, LEFT TO WESTHAM DRIVE, PICK UP PASSENGERS RIGHT TO HEXHAM ROAD, PICK UP PASSENGERS, LEFT TO IVERHAM ROAD, PICK UP PASSENGERS, RIGHT TO CHIPPENHAM ROAD PICK UP PASSENGERS RIGHT TO HEXHAM ROAD, PICK UP PASSENGERS AND TURN BACK AT KWAMAMBA STORES ON WESTHAM ROAD, PICK UP PASSENGERS LEFT TO HEXHAM ROAD, PICK UP PASSENGERS LEFT TO BROOKSFERN ROAD, PICK UP PASSENGERS RIGH TO TOTTENHAM PLACE, PICK UP PASSENGERS LEFT TO HEXHAM, LEFT TO TO WICKENHAM PLACE PICK UP PASSENGERS LEFT TO HEXAM, LEFT TO WESTHAM ROAD, PICK UP PASSENGERS LEFT TO HEXHAM, LEFT TO TWICKENHAM PLACE PICK UP PASSENGERS LEFT TO HEXAM, LEFT TO WESTHAM ROAD PICK UP PASSENGERS LEFT TO LENHAM PLACE PICK UP PASSENGERS LEFT TO HEXAM, LEFT TO WESTHAM ROAD PICK UP PASSENGERS LEFT TO LENHAM PLACE PASSENGERS RIGHT TO PASSENGERS LEFT TO HEXAM, LEFT TO WESTHAM ROAD PICK UP PASSENGERS LEFT TO LENHAM PLACE PASSENGERS RIGHT TO PASSENGERS LEFT TO HEXAM, LEFT TO WESTHAM ROAD PICK UP PASSENGERS LEFT TO LENHAM PLACE PASSENGERS RIGHT TO PASSENGERS LEFT TO HEXAM, LEFT TO WESTHAM ROAD PICK UP PASSENGERS LEFT TO LENHAM PLOK DAS AND ROAD PICK UP PASSENGERS LEFT TO PASSENGERS			
12.5	KZPRERC2759594 - PALM VIEW ROUTE INNER CIRCLE UNIT 20, 21, 23 AND 25 FROM PHOENIX PLAZA TAXI RANK NO.86 LEFT TO PERGUSUS ROAD PICK UP PASSENGERS, RIGHT TO PHOENIX HIGHWAY PICK UP PASSENGERS, LEFT TO HANNAFORD DRIVE PICK UP PASSENGERS, RIGHT TO CANEHAVEN DRIVE PICK UP PASSENGERS, RIGHT TO JG CHAMPION DRIVE PICK UP PASSENGERS, LEFT TO PALMVIEW DRIVE PICK UP PASSENGERS, RIGHT TO TRENANCE PARK DRIVE PICK UP PASSENGERS, LEFT TO CENTRAL PARK DRIVE PICK UP PASSENGERS LEFT TO PALMVIEW DRIVE PICK UP PASSENGERS RIGHT TO JG CHAMPION DRIVE PICK UP PASSENGERS, LEFT TO CANEHAVEN DRIVE PICK UP PASSENGERS, LEFT TO PALMVIEW DRIVE PICK UP PASSENGERS RIGHT TO JG CHAMPION DRIVE PICK UP PASSENGERS, LEFT TO CANEHAVEN DRIVE PICK UP PASSENGERS, LEFT TO HANNAFORD DRIVE PICK UP PASSENGERS RIGHT TO PHOENIX HIGHWAY PICK UP PASSENGERS, LEFT TO LONGCROFT, RIGHT TO PANDORA ROAD TO PHOENIX TAXI RANK NO.86 IN PHOENIX PLAZA.			
12.6	KZPRERC2759643 - TERRANCE MANOR ROUTE UNTI 15, 19, 20, 23 AND 24 FROM PHOENIX PLAZA RANK NO.86 PICK UP PASSENGERS, RIGHT TO PANDORA ROAD PICK UP PASSENGERS RIGHT TO PHARTHENON STREET PICK UP PASSENGERS RIGHT TO CHARTFORD DRIVE PCICK UP PASSENGERS, RIGHT TO CHARTFORD DRIVE PICK UP PASSENGERS, LEFT TO SUNFORD DRIVE PICK UP PASSENGERS, RIGHT TO ALLENFORD DRIVE PICK UP PASSENGERS, LEFT TO DIPSIDE ROAD PICK UP PASSENGERS, LEFT TO HANNAFORD DRIVE PICK UP PASSENGERS, LEFT TO CANEHAVEN DRIVE PICK UP PASSENGERS, INTO BROOKDALE DRIVE PICK UP PASSENGERS, LEFT TO CARDHAM DRIVE AND RETURN ON CARDHAM DRIVE TO JOIN CRESTBROOK DRIVE, LEFT TO PALMVIEW DRIVE PICK UP PASSENGERS, LEFT TO TENANCE PARK DRIVE PICK UP PASSENGERS, RIGHT TO CENTRAL PARK DRIVE PICK UP PASSENGERS, RIGHT TO PALMVIEW DRIVE PICK UP PASSENGERS, RIGHT TO CRESTBROOK DRIVE PICK UP PASSENGERS, RIGHT TO PHOENIX PICK UP PASSENGERS TO CANEHAVEN DRIVE PICK UP PASSENGERS, RIGHT TO HANNAFORD DRIVE PICK UP PASSENGERS, RIGHT TO PALMVIEW DRIVE PICK UP PASSENGERS, RIGHT TO HANNAFORD DRIVE PICK UP PASSENGERS, RIGHT TO PHOENIX HIGHWAY, PICK UP PASSENGERS, LEFT TO LONGCROFT, RIGHT TO PANDORA STREET TO PHOENIX TAXI RANK NO.86 IN PHOENIX HIZAZ.			
12.7	KZPRERC2759692 - UNIT 17, 18, 19, 20, 21 AND 22 FROM PHOENIX TAXI RANK NO.86 IN PHOENIX PLAZA, PICK UP PASSENGERS, LEFT TO PARTHENON PICK UP PASSENGERS, RIGHT TO PHOENIX HIGHWAY PICK UP PASSENGERS, LEFT TO STANMORE DRIVE PICK UP PASSENGERS, LEFT TO GROVE END DRIVE PICK UP PASSENGERS, LEFT TO RUDMORE DRIVE PICK UP PASSENGERS, LEFT TO FORESTHAVEN DRIVE PICK UP PASSENGERS, RIGHT TO VIEWHAVEN DRIVE PICK UP PASSENGERS, LEFT TO JG CHAMPION PICK UP PASSENGERS, LEFT TO CANEHAVEN DRIVE PICK UP PASSENGERS, LEFT TO FOREST HAVEN DRIVE PICK UP PASSENGERS, LEFT TO CANEHAVEN DRIVE PICK UP PASSENGERS, LEFT TO FOREST HAVEN DRIVE PICK UP PASSENGERS, LEFT TO CANEHAVEN DRIVE PICK UP PASSENGERS, LEFT TO FOREST HAVEN DRIVE PICK UP PASSENGERS, LEFT TO CANEHAVEN DRIVE PICK UP PASSENGERS, LEFT TO FOREST HAVEN DRIVE PICK UP PASSENGERS, LEFT TO CANEHAVEN DRIVE PICK UP PASSENGERS, LEFT TO FOREST HAVEN DRIVE PICK UP PASSENGERS, LEFT TO CANEHAVEN DRIVE PICK UP PASSENGERS, LEFT TO FOREST HAVEN DRIVE HANNAFORD DRIVE PICK UP PASSENGERS, RIGHT TO PHOENIX HIGHWAY, PICK UP PASSENGERS, LEFT TO LONGCROFT, RIGHT TO PANDORA ROAD TO PHOENIX TAXI RANK IN PHOENIX PLAZA.			

		<b>transport</b> Department: Transport Province of KwaZulu-Nata	GAZETTE LGKZNG23-2019-SEP REGION: ALL
12.8	FROM PHOENIX WHITEHOUSE PI LEFT TO M27 (JA PHOENIX TO VE FROM PHOENIX PASSENGERS R UP PASSENGER STREET TAXI RA RETURN ROUTE	CK UP POINT, PICK UP PASSENGERS IBU NGCOBO DRIVE) INTO IRELAND S RULAM (ALTERNATIVE ROUTE) TAXI RANK NO.86 PICK UP PASSENGI IGHT TO INDUSTRIAL PARK PICK UP F S, LEFT TO JG CHAMPION DRIVE PICK INK IN VERULAM. STREET TAXI RANK IN VERULAM, INT	HIGHWAY PCIK UP PASSENGER, TO RANK NO. 103 PICK UP PASSENGERS, RIGHT TO CONTINUE TO MT EDGECOMBE PICK UP POINT PICK UP PASSENGERS CONTINUE ON R103, TREET VERULAM AND RETURN ON THE SAME ROUTE. ERS LEFT TO PEGASUS STREET PICK UP PASSENGERS LEFT TO PHOENIX HIGHWAY PCIK UP ASSENGERS, RIGHT TO FERNHAM DRIVE PICK UP PASSENGERS, LEFT TO LENHAM DRIVE PICK UP PASSENGERS, LEFT TO R102 (GOPALAL HURBANS) RIGHT TO M27, LEFT RO IRELNAD
12.9	FROM PHOENIX PICK UP PASSE	<b>IGERS RIGHT TO PHOENIX HIGHWAY</b>	PICK UP PASSENGERS LEFT TO PANDORA STREET PICK UP PASSENGERS LEFT TO PARTHENON PICK UP PASSENGERS RIGHT TO R102, LEFT TO SIPHOSETHU ROAD, LEFT TO FLANDERS DRIVE N TO PHOENIX PLAZA TAXI RANK NO.86 IN PHOENIX PLAZA ON THE SAME ROUTE.
12.10	FROM PHOENIX PARTHENON PIC FLANDERS DRIV STREET, LEFT T RANK 39 IN DUR FROM BRAMFISI RANK 57 IN DUR FROM JULIUS N RANK 250 IN DUI	X: UP PASSENGERS, RIGHT TOPHOE! E, INTO M41, RIGHT INTO BRAMFISHE O A B XUMA STREET INTO RANK NO.7 BAN HER ROAD LEFT TO GREY STREET LE BAN YERERE AVENUE RIGHT TO MARKET RBAN HER ROAD INTO DAVID WEBSTER STF	PICK UP PASSENGERS, LEFT TO PANDORA STREET PICK UP PASSENGERS, LEFT TO NX HIGHWAY PICK UP PASSENGERS, RIGHT TO R102, LEFT TO SIPHOSETHU ROAD, LEFT TO R ROAD, LEFT TO SOLDIERS WAY LEFT TO DENNIS HURLEY STREET, LEFT TO INGCUCE 9 IN DURBAN. FT TO PRINCE EDWARD STREET TO RANK NO.39 IN DURBAN AND RETURN TO PHOENIX. ROAD RIGHT TO JOHANNES NKOSI STREET TO RANK 57 IN DURBAN AND RETURN TO PHOENIX. REET RIGHT TO JULIUS NYERERE AVENUE, RIGHT TO MARKET ROAD TAXI RANKNO.250 AND

		<b>transport</b> Department: Transport Province of KwaZulu-Natal		GAZETTE LGKZNG23-2019-SEP REGION: ALL	
1) 3)	Application Nur Applicant: R SI	nber: APP0115476	2) 4)	Gazette Number: LGKZNG23-2019-SEP Applicant Address:	
3)	ID NO. 6904225		4)	PO BOX 556 MOUNT EDGECOMBE 4300	
5)	Existing Licenc ID NO. NOT APP	e Holder: NOT APPLICABLE PLICABLE	6)	Existing Licence Holder Address: NOT APPLICABLE	
7)	Type of applica	tion: NEW OPERATING LICENCE	8)	Operating Licence Number: 1263207	
9)	Vehicle Type: N	IINIBUS TAXI	10)	1 X 9-16 (SEATED) + 0 (STANDING)	
11)	Region: GREAT	ER NORTH			
12.1	FROM PHOENIX PHOENIX HIGH PASSENGERS, UP PASSENGER	NAY, PICK UP PASSENGERS, RIGHT TO LONG BURY, LEFT TO FERNHAM DRIE, PICK UP PASSENGERS INT	ASSENGERS, LI PICK UP PASSE O INDUSTRIAL I RS RIGHT TO P	EFT TO LONGCROFT ROAD, PICK UP PASSENGERS, RIGHT TO ENGERS, CROSS PHOENIX HIGHWAY TO LENHAM DRIVE PICK UP PARK DRIVE PICK UP PASSENGERS LEFT TO HUNSLET DRIVE PICK HOENIX HIGHWAY, PICK UP PASSENGERS TO HILLHEAD DRIVE	
12.2	KZPRERC2759447 - INNER CIRCLE UNIT 1, 2, 3, 4, 7 AND 8 FROM PHOEMIX TAXI RANK NO.86, LEFT TO LONGCROFT PICK UP PASSENGERS, RIGHT TO PHOENIX HIGHWAY PICK UP PASSENGERS, RIGHT TO RIDGECRORT DRIVE PICK UP PASSENGERS, RIGHT TO LONGBURRY DRIVE PICK UP PASSENGERS, LEFT TO CROFTBURY DRIVE PICK UP PASSENGERS, LEFT TO EASTBURY DRIVE PICK UP PASSENGERS, RIGHT TO WHITE HOUSE SHOPPING CENTRE. FROM WHITE HOUSE SHOPPING CENTRE INTO R103 LEFT INTO PHOENIX HIGHWAY, LEFT TO GREENBURY DRIVE, LEFT TO DALEVIEW DRIVE, LEFT TO STONEBRIDGE DRIVE, LEFT TO RISEGATE DRIVE, LEFT TO STONEBRIDGE DRIVE AGAIN, RIGHT TO GREENBURY DRIVE, LEFT TO TOWER ROAD, LEFT TO CARDINAL ROAD, RIGHT TO STONEBRIDGE DRIVE, LEFT TO ACARA STREET, LEFT TO STONEBRIDGE DRIVE, LEFT TO PHOENIX HIGHWAY, RIGHT TO PANDORA INTO PHOENIX PLAZA TAXI RANK NO.86.				
12.3	KZPRERC2759496 - INNER CIRCLE UNIT 1, 2, 3, 4, 5, 6, 7, 8, 9, 10, 11, 12 AND 13 FROM PHOENIX TAXI RANK NO. 86 TO PANDORA ROAD, RIGHT TO LONGCROFT PICK UP PASSENGERS, RIGHT TO LONGBURY DRIVE PICK UP PASSENGERS, INTO LENHAM DRIVE PICK UP PASSENGERS, LEFT TO WHETSTONE DRIVE, PICK UP PASSENGERS, LEFT TO BROOKSTONE DRIVE PICK UP PASSENGERS AND RETURN AT THE CLINIC, PICK UP PASSENGERS, LEFT TO FERNHAM DRIVE PICK UP PASSENGERS, LEFT TO PHOENIX INDUTRIAL PARK PICK UP PASSENGERS RIGHT TO PHOENIX HIGHWAY PICK UP PASSENGERS LEFT TO CLAYFIELD DRIVE PICK UP PASSENGERS, LEFT TO PHOENIX HIGHWAY PICK UP PASSENGERS, LEFT TO REDBURY DRIVE, LEFT TO RUSTON PLACE PICK UP PASSENGERS, LEFT TO PHOENIX HIGHWAY PICK UP PASSENGERS, RIGHT TO ROCKFORD DRIVE, LEFT TO RUSTON PLACE PICK UP PASSENGERS, LEFT TO PHOENIX HIGHWAY PICK UP PASSENGERS, RIGHT TO ROCKFORD DRIVE, LEFT TO RUSTON PLACE PICK UP PASSENGERS, LEFT TO PHOENIX HIGHWAY PICK UP PASSENGERS, RIGHT TO ROCKFORD DRIVE, LEFT TO RUSTON PLACE PICK UP PASSENGERS, LEFT TO PHOENIX HIGHWAY PICK UP PASSENGERS, RIGHT TO ROCKFORD DRIVE, LEFT TO RUSTON PLACE PICK UP PASSENGERS, LEFT TO PHOENIX HIGHWAY PICK UP PASSENGERS, RIGHT TO ROTO WHITE HOUSE AND RETURN ON THE SAME ROUTE.				
12.4	KZPRERC2759545 - INNER CIRCLE UNTI 13, 14, 15 AND 16 FROM PHOENIX PLAZA TAXI RANK NO.86, RIGHT TO PANDORA STREET PICK UP PASSENGERS, RIGHT TO PHATHEON STREET PICK UP PASSENGERS, RIGHT TO J G CHAMPION DRIVE PICK UP PASSENGERS, RIGHT TO BRAISFORD AVENUE PICK UP PASSENGERS INTO TATFORD AVENUE PICK UP PASSENGERS, LEFT TO NUEFORD AVENUE PICK UP PASSENGERS, RIGHT TO BRAISFORD AVENUE PICK UP PASSENGERS, RIGHT TO LENHAM DRIVE PICK UP PASSENGERS, LEFT TO NORTHCROFT AVENUE PICK UP PASSENGERS, LEFT TO AVENUE PICK UP PASSENGERS, RIGHT TO I VENHAM DRIVE PICK UP PASSENGERS, RIGHT TO ESLEEN CRESCENT PICK UP PASSENGERS LEFT TO NORTHCROFT DRIVE PICK UP PASSENGERS, LEFT TO CONTHCROFT PICK UP PASSENGERS RIGHT TO RUFFLEEN ROAD PICK UP PASSENGERS RIGHT TO LENHAM DRIVE PICK UP PASSENGERS, LEFT TO VESTHAM DRIVE, PICK UP PASSENGERS RIGHT TO HEXHAM ROAD, PICK UP PASSENGERS, LEFT TO IVERHAM ROAD, PICK UP PASSENGERS RIGHT TO CHIPPENHAM ROAD PICK UP PASSENGERS RIGHT TO UESTHAM ROAD, PICK UP PASSENGERS, LEFT TO VESTHAM ROAD, PICK UP PASSENGERS RIGHT TO LENHAM DRIVE, PICK UP PASSENGERS RIGHT TO CHIPPENHAM ROAD PICK UP PASSENGERS RIGHT TO VESTHAM ROAD, PICK UP PASSENGERS, LEFT TO NERHAM ROAD, PICK UP PASSENGERS RIGHT TO CHIPPENHAM ROAD PICK UP PASSENGERS RIGHT TO HEXHAM ROAD, PICK UP PASSENGERS ND TURN BACK AT KWAMAMBA STORES ON WESTHAM ROAD, PICK UP PASSENGERS LEFT TO HEXHAM, LEFT TO TO VICKENHAM PLACE PICK UP PASSENGERS LEFT TO HEXHAM, LEFT TO VESTHAM ROAD PICK UP PASSENGERS LEFT TO HEXHAM, LEFT TO TWICKENHAM PLACE PICK UP PASSENGERS LEFT TO HEXHAM, LEFT TO VESTHAM ROAD PICK UP PASSENGERS LEFT TO LENHAM PICK UP PASSENGERS RIGHT TO JG CHAMPION DRIVE PICK UP PASSENGERS LEFT TO PHOENIX HIGHWAY RIGHT TO PHATHEON INTO PHOENIX PLAZA TAXI RANK NO.86.				
12.5	KZPRERC2759594 - PALM VIEW ROUTE INNER CIRCLE UNIT 20, 21, 23 AND 25 FROM PHOENIX PLAZA TAXI RANK NO.86 LEFT TO PERGUSUS ROAD PICK UP PASSENGERS, RIGHT TO PHOENIX HIGHWAY PICK UP PASSENGERS, LEFT TO HANNAFORD DRIVE PICK UP PASSENGERS, RIGHT TO CANEHAVEN DRIVE PICK UP PASSENGERS, RIGHT TO JG CHAMPION DRIVE PICK UP PASSENGERS, LEFT TO PALMVIEW DRIVE PICK UP PASSENGERS, RIGHT TO TRENANCE PARK DRIVE PICK UP PASSENGERS, LEFT TO CENTRAL PARK DRIVE PICK UP PASSENGERS LEFT TO PALMVIEW DRIVE PICK UP PASSENGERS RIGHT TO JG CHAMPION DRIVE PICK UP PASSENGERS, LEFT TO CANEHAVEN DRIVE PICK UP PASSENGERS, LEFT TO PALMVIEW DRIVE PICK UP PASSENGERS RIGHT TO JG CHAMPION DRIVE PICK UP PASSENGERS, LEFT TO DRIVE PICK UP PASSENGERS RIGHT TO TO PHOENIX HIGHWAY PICK UP PASSENGERS, LEFT TO LONGCROFT, RIGHT TO PANDORA ROAD TO PHOENIX TAXI RANK NO.86 IN PHOENIX HIGHWAY PICK UP PASSENGERS, LEFT TO LONGCROFT, RIGHT TO PANDORA ROAD TO PHOENIX TAXI RANK NO.86 IN PHOENIX PLAZA.				
12.6	KZPRERC2759643 - TERRANCE MANOR ROUTE UNTI 15, 19, 20, 23 AND 24 FROM PHOENIX PLAZA RANK NO.86 PICK UP PASSENGERS, RIGHT TO PANDORA ROAD PICK UP PASSENGERS RIGHT TO PHARTHENON STREET PICK UP PASSENGERS RIGHT TO CHARTFORD DRIVE PICICK UP PASSENGERS, RIGHT TO CHARTFORD DRIVE PICK UP PASSENGERS, LEFT TO SUNFORD DRIVE PICK UP PASSENGERS, RIGHT TO ALLENFORD DRIVE PICK UP PASSENGERS, LEFT TO DIPSIDE ROAD PICK UP PASSENGERS, LEFT TO HANNAFORD DRIVE PICK UP PASSENGERS, LEFT TO CANEHAVEN DRIVE PICK UP PASSENGERS, INTO BROOKDALE DRIVE PICK UP PASSENGERS, LEFT TO CARDHAM DRIVE AND RETURR NO CARDHAM DRIVE TO JOIN CRESTBROOK DRIVE, LEFT TO PALMVIEW DRIVE PICK UP PASSENGERS, LEFT TO TENANCE PARK DRIVE PICK UP PASSENGERS, RIGHT TO CENTRAL PARK DRIVE PICKUP PASSENGERS, RIGHT TOPALMVIEW DRIVE PICK UP PASSENGERS, RIGHT TO CRESTBROOK DRIVE PICK UP PASSENGERS, RIGHT TO PALMVIEW DRIVE PICK UP PASSENGERS, RIGHT TO CRESTBROOK DRIVE PICK UP PASSENGERS, RIGHT TO PASSENGERS TO CANEHAVEN DRIVE PICK UP PASSENGERS, RIGHT TO CANDHAM DRIVE TO LETT TO BROOKDALE DRIVE PICK UP PASSENGERS TO CANEHAVEN DRIVE PICK UP PASSENGERS, RIGHT TO CRESTBROOK DRIVE PICK UP PASSENGERS, RIGHT TOPALMVIEW DRIVE PICKUP PASSENGERS, RIGHT TO HANNAFORD DRIVE PICK UP PASSENGERS, RIGHT TO PHOENIX HIGHWAY, PICK UP PASSENGERS, LEFT TO LONGCROFT, RIGHT TO PANDORA STREET TO TOHONNY TO HOENIX TAXI RANK NO.86 IN PHOENIX HIZAZ.				
12.7	KZPRERC2759692 - UNIT 17, 18, 19, 20, 21 AND 22 FROM PHOENIX TAXI RANK NO.86 IN PHOENIX PLAZA, PICK UP PASSENGERS, LEFT TO PARTHENON PICK UP PASSENGERS, RIGHT TO PHOENIX HIGHWAY PICK UP PASSENGERS, LEFT TO STANMORE DRIVE PICK UP PASSENGERS, LEFT TO GROVE END DRIVE PICK UP PASSENGERS, LEFT TO RUDMORE DRIVE PICK UP PASSENGERS, LEFT TO STANMORE DRIVE PICK UP PASSENGERS, RIGHT TO VIEWHAVEN DRIVE PICK UP PASSENGERS, LEFT TO JG CHAMPION PICK UP PASSENGERS, LEFT TO CANEHAVEN DRIVE PICK UP PASSENGERS, LEFT TO FOREST HAVEN DRIVE PICK UP PASSENGERS, LEFT TO CANEHAVEN DRIVE PICK UP PASSENGERS, LEFT TO FOREST HAVEN DRIVE PICK UP PASSENGERS, LEFT TO CANEHAVEN DRIVE PICK UP PASSENGERS, LEFT TO FOREST HAVEN DRIVE PICK UP PASSENGERS, LEFT TO CANEHAVEN DRIVE PICK UP PASSENGERS, LEFT TO FOREST HAVEN DRIVE PICK UP PASSENGERS, LEFT TO CANEHAVEN DRIVE PICK UP PASSENGERS, LEFT TO FOREST HAVEN DRIVE PICK UP PASSENGERS, LEFT TO CANEHAVEN DRIVE PICK UP PASSENGERS, LEFT TO FOREST HAVEN DRIVE HANNAFORD DRIVE PICK UP PASSENGERS, RIGHT TO PHOENIX HIGHWAY, PICK UP PASSENGERS, LEFT TO LONGCROFT, RIGHT TO PANDORA ROAD TO PHOENIX TAXI RANK IN PHOENIX PLAZA.				

		<b>transport</b> Department: Transport Province of KwaZulu-Nata	GAZETTE LGKZNG23-2019-SEP REGION: ALL
12.8	FROM PHOENIX WHITEHOUSE PI LEFT TO M27 (JA PHOENIX TO VE FROM PHOENIX PASSENGERS R UP PASSENGERS STREET TAXI RA RETURN ROUTE	CK UP POINT, PICK UP PASSENGERS BU NGCOBO DRIVE) INTO IRELAND S RULAM (ALTERNATIVE ROUTE) TAXI RANK NO.86 PICK UP PASSENG IGHT TO INDUSTRIAL PARK PICK UP S, LEFT TO JG CHAMPION DRIVE PIC INK IN VERULAM. STREET TAXI RANK IN VERULAM, INT	CHIGHWAY PCIK UP PASSENGER, TO RANK NO.103 PICK UP PASSENGERS, RIGHT TO CONTINUE TO MT EDGECOMBE PICK UP POINT PICK UP PASSENGERS CONTINUE ON R103, STREET VERULAM AND RETURN ON THE SAME ROUTE. ERS LEFT TO PEGASUS STREET PICK UP PASSENGERS LEFT TO PHOENIX HIGHWAY PCIK UP PASSENGERS, RIGHT TO FERNHAM DRIVE PICK UP PASSENGERS, LEFT TO LENHAM DRIVE PICK K UP PASSENGERS, LEFT TO R102 (GOPALAL HURBANS) RIGHT TO M27, LEFT RO IRELNAD
12.9	FROM PHOENIX PICK UP PASSE	<b>IGERS RIGHT TO PHOENIX HIGHWAY</b>	PICK UP PASSENGERS LEFT TO PANDORA STREET PICK UP PASSENGERS LEFT TO PARTHENON PICK UP PASSENGERS RIGHT TO R102, LEFT TO SIPHOSETHU ROAD, LEFT TO FLANDERS DRIVE IN TO PHOENIX PLAZA TAXI RANK NO.86 IN PHOENIX PLAZA ON THE SAME ROUTE.
12.10	FROM PHOENIX PARTHENON PIC FLANDERS DRIV STREET, LEFT T RANK 39 IN DUR FROM BRAMFISI RANK 57 IN DUR FROM JULIUS N' RANK 250 IN DUI	X: UP PASSENGERS, RIGHT TOPHOE E, INTO M41, RIGHT INTO BRAMFISHI O A B XUMA STREET INTO RANK NO. BAN HER ROAD LEFT TO GREY STREET LI BAN YERERE AVENUE RIGHT TO MARKET RBAN HER ROAD INTO DAVID WEBSTER ST	PICK UP PASSENGERS, LEFT TO PANDORA STREET PICK UP PASSENGERS, LEFT TO NIX HIGHWAY PICK UP PASSENGERS, RIGHT TO R102, LEFT TO SIPHOSETHU ROAD, LEFT TO ER ROAD, LEFT TO SOLDIERS WAY LEFT TO DENNIS HURLEY STREET, LEFT TO INGCUCE 79 IN DURBAN. EFT TO PRINCE EDWARD STREET TO RANK NO.39 IN DURBAN AND RETURN TO PHOENIX. ROAD RIGHT TO JOHANNES NKOSI STREET TO RANK 57 IN DURBAN AND RETURN TO PHOENIX. REET RIGHT TO JULIUS NYERERE AVENUE, RIGHT TO MARKET ROAD TAXI RANKNO.250 AND

		<b>transport</b> Department: Transport Province of KwaZulu-Natal		GAZETTE LGKZNG23-2019-SEP REGION: ALL		
1)	Application Num	iber: APP0115485	2)	Gazette Number: LGKZNG23-2019-SEP		
3)	Applicant: SM M ID NO. 64080456 Association: ES		4)	Applicant Address: P O BOX 62303 ESTCOURT KWAZULU- NATAL		
5)	Existing Licence ID NO. NOT APP	Holder: NOT APPLICABLE LICABLE	6)	3310 Existing Licence Holder Address: NOT APPLICABLE		
7)	Type of applicat	ion: NEW OPERATING LICENCE	8)	Operating Licence Number: LGKZN0303001239		
9)	Vehicle Type: M		10)	1 X 15 (SEATED) + 0 (STANDING)		
11)	Region: UTHUK	ELA				
12.1	2202EN2202EN0	0050198 - HLATHIKHULU TO ESCOURT				
	POLICE STATION ROAD, RICHMON IN REVERSE. OR	I, TURN TO P29 LOADING ALONG THE ROUTE U ID ROAD, CONNOR STREET, TURN LET INTO AL	IP DUTCH GOODHON EXANDRA STREET I	40, PROCEED ALONG P28-9 VIA NHLALAKAHLE NTABAMHLOPHE ME, OFFLOADING ONLY ALONG P29 INTO MARTIN ROAD, HELLET NTO TAXI RANK ESCOURT AND RETURN ALONG FORWARD ROUTE		
	ALEXANDRA STR	D TAXI RANK IN HLATHIKHULU P170, INTO R103 REET RANK ESCOURT, DIRECT AND RETURN .	3, INTO DRUMMOND	ROAD, INTO ALBERT STREET INTO HARDING STREET, INTO		
	ALONG ALEXANI	D TAXI RANK IN HLATHIKHULU P171 INTO R103, DRA STREET INTO TAXI RANK ESCOURT AND R		IILLER ROAD, SUBWAY ROAD, ALBERT STREET, PHILLIP STREET,		
	OR FROM APPROVED TAXI RANK IN HLATHIKHULU INTO P28 JOIN P379, PASSING KWADLAMINI, KWANDABA, JOIN P29, PROCEED TO HARRY MILLER ROAD, SUBWAY ROAD, INTO ALBERT STREET, PHILLIP STREET, ALEXANDRA STREET, INTO TAXI RANK ESCOURT. OFFLOADING, LOADING AND RETURN.					
	SETTING DOWN AND PICKING UP PASSENGERS:					
	2. NARROWTEX 3. MASONITE INT	DRY ROAD R103 INTO CONNOR STREET INTO AI INTO LOSKOP ROAD; "O BROOMCLIFFE ROAD; "O BANK ROAD; AND BANK ROAD.	LEXANDRA STREET	INTO TAXI RANK.		
12.2		0050199 - HLATHIKHULU TO MOOI RIVER				
	FROM HLATHIKH ROUTE IN REVE		, INTO K. P. X. 0088 N	1001 RIVER TAXI RANK AND RETURN ALONG THE FORWARD		
12.3	FROM APPROVE SCHOOL, INTO I ROAD, RICHMON	P29, NTABAMHLOPHE ROAD, OFFLOADING ONL	Y PASS SHAYAMOY	, A 1416, LOADING AND OFFLOADING INTO EMTSHEZI HIGH A, NEWLANDS, LOCKSLOY, WEMBEZI INTO A MARTIN ROAD, HELLET IEET INTO THE TAXI RANK, OFFLOADING AND LOADING AND		
	ALTERNATIVE FROM P29 INTO AND RETURN.	HARRY MILLER ROAD, SUBWAY ROAD, ALBERT	STREET ALONG AL	EXANDRA STREET, INTO THE TAXI RANK, OFFLOADING, LOADING		
12.4	2202EN2202EN0	0050205 - MDWEBU TO ESCOURT				
	LOCHSLOY, WE			PASS EMTSHEZI HIGH SCHOOL, SHAYAMOYA, NEWLANDS, NOR STREET, LEFT INTO ALEXANDRA STREET, INTO TAXI RANK ANI		
12.5	2202EN2202EN0 1. PASSENGERS 2. ON THE INBOI JOHANNESBUR DESTINATION R, 3. ON THE RETU 4. ENTRY OR RA MUST BE SUPPLED 5. WITHOUT HAV (B) OF ACT 22 OI BE SUPPLIED TO 6. AT RANKS, WI RANK, EXCESS \\ 7. RANK PERMIT PARTICULAR MA 8. THE VEHICLE	0050217 - CONDITIONS/RESTRICTIONS MAY BE PICKED UP AND / OR SET DOWN ONLY IND TRIP TO DURBAN, PIETERMARITZBURG, EM & NO PASSENGERS MAY BE PICKED UP ENROU ANK. RN TRIP TO DUNDEE, NO PASSENGERS MAY BI NKING ON PRIVATE PROPERTY IS NOT PERMIT IED TO THE BOARD BEFORE UPLIFTING THE OI ING ENTERED INTO AN AGREEMENT WITH THE 2000, PICKING UP OR SETTING DOWN OF PAS THE BOARD. IETHER ON-STREET OR OFF-STREET, ONLY TH VEHICLES MUST HOLD ELSEWHERE AT DESIGN S OR LETTERS OF AUTHORITY MUST BE PRODI JOR TOWNS AND CITIES AND IN PARTICULAR I MUST BE COVERED BY MOTOR VEHICLE INSUF	MPANGENI, VEREEN ITE FROM LEAVING T E SET DOWN UNTIL TED WITHOUT THE I PERATING LICENCE OTHER OPERATOR SENGERS ON SUCH IE TAXIS THAT CAN I IATED HOLDING ARF UCED WHEN UPLIFT N RESPECT OF INTE TANCE AS WELL AS	ING, IN RESPECT OF ALL RANKS IN MUNICIPAL ARREARS, IN R-PROVINCIAL DESTINATIONS.		
	GOOD FAITH AN DUE TO IT HAVIN	D SUCH ROUTE WILL BE INVALID SHOULD IT TF	RANSPIRE THAT THE R FALSE INFORMATI	ROUTE OR PORTION THEREOF WILL, OR HAS CAUSED CONFLICT ON SUPPLIED TO THE BOARD, OR AS A RESULT OF AN ERROR. IN		

		transport		GAZETTE
2		Department: Transport		
	AND	Province of KwaZulu-Natal		REGION: ALL
1)	Application Nur	nber: APP0115489	2)	Gazette Number: LGKZNG23-2019-SEP
3)	Applicant: R SIN ID NO. 69042250 Association: PH		4)	Applicant Address: PO BOX556 MOUNT EDGECOMBE 4300
5)	Existing Licence ID NO. NOT APP	e <b>Holder:</b> NOT APPLICABLE PLICABLE	6)	Existing Licence Holder Address: NOT APPLICABLE
7)	Type of applicat	ion: NEW OPERATING LICENCE	8)	Operating Licence Number: 1277252
9)	Vehicle Type: M		10)	1 X 9-16 (SEATED) + 0 (STANDING)
11)	Region: GREAT			
12.1	FROM PHOENIX PHOENIX HIGHV PASSENGERS, I UP PASSENGEF	VAY, PICK UP PASSENGERS, RIGHT TO LONG BURY, PICI LEFT TO FERNHAM DRIE, PICK UP PASSENGERS INTO IN	K UP PASS DUSTRIAL RIGHT TO P	EFT TO LONGCROFT ROAD, PICK UP PASSENGERS, RIGHT TO ENGERS, CROSS PHOENIX HIGHWAY TO LENHAM DRIVE PICK UP PARK DRIVE PICK UP PASSENGERS LEFT TO HUNSLET DRIVE PICK HOENIX HIGHWAY, PICK UP PASSENGERS TO HILLHEAD DRIVE
12.2	KZPRERC2759447 - INNER CIRCLE UNIT 1, 2, 3, 4, 7 AND 8 FROM PHOEMIX TAXI RANK NO.86, LEFT TO LONGCROFT PICK UP PASSENGERS, RIGHT TO PHOENIX HIGHWAY PICK UP PASSENGERS, RIGHT TO RIDGECRORT DRIVE PICK UP PASSENGERS, RIGHT TO LONGBURRY DRIVE PICK UP PASSENGERS, LEFT TO CROFTBURY DRIVE PICK UP PASSENGERS, LEFT TO EASTBURY DRIVE PICK UP PASSENGERS, RIGHT TO WHITE HOUSE SHOPPING CENTRE. FROM WHITE HOUSE SHOPPING CENTRE INTO R103 LEFT INTO PHOENIX HIGHWAY, LEFT TO GREENBURY DRIVE, LEFT TO DALEVIEW DRIVE, LEFT TO STONEBRIDGE DRIVE, LEFT TO RISEGATE DRIVE, LEFT TO ASTONEBRIDGE DRIVE AGAIN, RIGHT TO GREENBURY DRIVE, LEFT TO TOWER ROAD, LEFT TO CARDINAL ROAD, RIGHT TO STONEBRIDGE DRIVE, LEFT TO ACARA STREET, LEFT TO STONEBRIDGE DRIVE, LEFT TO PHOENIX HIGHWAY, RIGHT TO PHOENIX PLAZA TAXI RANK NO.86.			
12.3	KZPRERC2759496 - INNER CIRCLE UNIT 1, 2, 3, 4, 5, 6, 7, 8, 9, 10, 11, 12 AND 13 FROM PHOENIX TAXI RANK NO. 86 TO PANDORA ROAD, RIGHT TO LONGCROFT PICK UP PASSENGERS, RIGHT TO LONGBURY DRIVE PICK UP PASSENGERS, INTO LENHAM DRIVE PICK UP PASSENGERS, LEFT TO WHETSTONE DRIVE, PICK UP PASSENGERS, LEFT TO BROOKSTONE DRIVE PICK UP PASSENGERS AND RETURN AT THE CLINIC, PICK UP PASSENGERS, LEFT TO FERNHAM DRIVE PICK UP PASSENGERS, LEFT TO PHOENIX INDUTRIAL PARK PICK UP PASSENGERS RIGHT TO PHOENIX HIGHWAY PICK UP PASSENGERS LEFT TO CLAYFIELD DRIVE PICK UP PASSENGERS, LEFT TO CRANBROOK DRIVE PICK UP PASSENGERS, RIGHT TO ROCKFORD DRIVE, LEFT TO REDBURY DRIVE, LEFT TO RUSTON PLACE PICK UP PASSENGERS, LEFT TO PHOENIX HIGHWAY PICK UP PASSENGERS, RIGHT TO ROBURY DRIVE, LEFT TO RUSTON PLACE PICK UP PASSENGERS, LEFT TO PHOENIX HIGHWAY PICK UP PASSENGERS, RIGHT TO ROBURY DRIVE, LEFT TO RUSTON PLACE PICK UP PASSENGERS, LEFT TO PHOENIX HIGHWAY PICK UP PASSENGERS, RIGHT TO ROBURY DRIVE, LEFT TO RUSTON PLACE PICK UP			
12.4	KZPRERC2759545 - INNER CIRCLE UNTI 13, 14, 15 AND 16 FROM PHOENIX PLAZA TAXI RANK NO.86, RIGHT TO PANDORA STREET PICK UP PASSENGERS, RIGHT TO PHATHEON STREET PICK UP PASSENGERS, RIGHT TO J G CHAMPION DRIVE PICK UP PASSENGERS, RIGHT TO BRAISFORD AVENUE PICK UP PASSENGERS INTO TATFORD AVENUE PICK UP PASSENGERS, LEFT TO NUEFORD AVENUE PICK UP PASSENGERS, LEFT TO SUNFORD AVENUE PIC UP PASSENGERS, RIGHT TO LENHAM DRIVE PICK UP PASSENGERS, LEFT TO NORTHCROFT AVENUE PICK UP PASSENGERS LEFT TO SUNFORD AVENUE PICK UP PASSENGERS, RIGHT TO LENHAM DRIVE PICK UP PASSENGERS, LEFT TO NORTHCROFT AVENUE PICK UP PASSENGERS LEFT TO AVELEN CRESCENT PICK UP PASSENGERS RIGHT TO LENHAM DRIVE PICK UP PASSENGERS, RIGHT TO SUBJECT AVENUE PICK UP PASSENGERS LEFT TO NORTHCROFT DRIVE PICK UP PASSENGERS, LEFT TO ROAD PICK UP PASSENGERS, RIGHT TO TO UFFLEEN ROAD PICK UP PASSENGERS RIGHT TO LENHAM DRIVE PICK UP PASSENGERS, LEFT TO WESTHAM DRIVE, PICK UP PASSENGERS RIGHT TO HEXHAM ROAD, PICK UP PASSENGERS, ALEFT TO IVERHAM ROAD, PICK UP PASSENGERS, RIGHT TO CHIPPENHAM ROAD PICK UP PASSENGERS RIGHT TO HEXHAM ROAD, PICK UP PASSENGERS AND TURN BACK AT KWAMAMBA STORES ON WESTHAM ROAD, PICK UP PASSENGERS LEFT TO HEXHAM ROAD, PICK UP PASSENGERS AND TURN BACK AT KWAMAMBA STORES RIGH TO TOTTENHAM PLACE, PICK UP PASSENGERS LEFT TO HEXHAM ROAD, PICK UP PASSENGERS AND TURN BACK AT KWAMAMBA STORES ON WESTHAM ROAD, PICK UP PASSENGERS LEFT TO HEXHAM ROAD, PICK UP PASSENGERS LEFT TO BROOKSFENN ROAD, PICK UP PASSENGERS RIGH TO TOTTENHAM PLACE, PICK UP PASSENGERS LEFT TO HEXHAM, ROAD, PICK UP PASSENGERS LEFT TO HEXAM, LEFT TO WESTHAM ROAD PICK UP PASSENGERS, LEFT TO HEXHAM, ROAD, PICK UP PASSENGERS RIGHT TO JG CHAMPION DRIVE PICK UP PASSENGERS LEFT TO PHOENIX HIGHWAY RIGHT TO PHATHEON INTO PHOENIX PLAZA TAXI RANK NO.86.			
12.5	KZPRERC2759594 - PALM VIEW ROUTE INNER CIRCLE UNIT 20, 21, 23 AND 25 FROM PHOENIX PLAZA TAXI RANK NO.86 LEFT TO PERGUSUS ROAD PICK UP PASSENGERS, RIGHT TO PHOENIX HIGHWAY PICK UP PASSENGERS, LEFT TO HANNAFORD DRIVE PICK UP PASSENGERS, RIGHT TO CANEHAVEN DRIVE PICK UP PASSENGERS, RIGHT TO JG CHAMPION DRIVE PICK UP PASSENGERS, LEFT TO PALMVIEW DRIVE PICK UP PASSENGERS, RIGHT TO TRENANCE PARK DRIVE PICK UP PASSENGERS, LEFT TO CENTRAL PARK DRIVE PICK UP PASSENGERS LEFT TO PALMVIEW DRIVE PICK UP PASSENGERS RIGHT TO JG CHAMPION DRIVE PICK UP PASSENGERS, LEFT TO CANEHAVEN DRIVE PICK UP PASSENGERS, LEFT TO ALMVIEW DRIVE PICK UP PASSENGERS RIGHT TO JG CHAMPION DRIVE PICK UP PASSENGERS, LEFT TO LONGCROFT, RIGHT TO PANDORA ROAD TO PHOENIX TAXI RANK NO.86 IN PHOENIX HIGHWAY PICK UP PASSENGERS, LEFT TO LONGCROFT, RIGHT TO PANDORA ROAD TO PHOENIX TAXI RANK NO.86 IN PHOENIX PLAZA.			
12.6	KZPRERC2759643 - TERRANCE MANOR ROUTE UNTI 15, 19, 20, 23 AND 24 FROM PHOENIX PLAZA RANK NO.86 PICK UP PASSENGERS, RIGHT TO PANDORA ROAD PICK UP PASSENGERS RIGHT TO PHARTHENON STREET PICK UP PASSENGERS RIGHT TO CHARTFORD DRIVE PICK UP PASSENGERS, RIGHT TO CHARTFORD DRIVE PICK UP PASSENGERS, LEFT TO SUNFORD DRIVE PICK UP PASSENGERS, RIGHT TO ALLENFORD DRIVE PICK UP PASSENGERS, LEFT TO DIPSIDE ROAD PICK UP PASSENGERS, LEFT TO HANNAFORD DRIVE PICK UP PASSENGERS, LEFT TO CANEHAVEN DRIVE PICK UP PASSENGERS, INTO BROOKDALE DRIVE PICK UP PASSENGERS, LEFT TO CARDHAM DRIVE AND RETURN ON CARDHAM DRIVE TO JOIN CRESTBROOK DRIVE, LEFT TO PALMVIEW DRIVE PICK UP PASSENGERS, LEFT TO TENANCE PARK DRIVE PICK UP PASSENGERS, RIGHT TO CENTRAL PARK DRIVE PICK UP PASSENGERS, RIGHT TO PALMVIEW DRIVE PICK UP PASSENGERS, RIGHT TO CRESTBROOK DRIVE PICK UP PASSENGERS, RIGHT TO PALMVIEW DRIVE PICK UP PASSENGERS, RIGHT TO CRESTBROOK DRIVE PICK UP PASSENGERS, RIGHT TO PALMVIEW DRIVE PICK UP PASSENGERS, RIGHT TO THANNAFORD DRIVE PICK UP PASSENGERS, RIGHT TO PALMVIEW DRIVE PICK UP PASSENGERS, RIGHT TO THANNAFORD DRIVE PICK UP PASSENGERS, RIGHT TO PALMVIEW DRIVE PICK UP PASSENGERS, RIGHT TO TO HANNAFORD DRIVE PICK UP PASSENGERS, RIGHT TO PHOENIX HIGHWAY, PICK UP PASSENGERS, LEFT TO LONGCROFT, RIGHT TO PANDORA STREET TO PHOENIX TAXI RANK NO.86 IN PHOENIX PLAZA.			
12.7	KZPRERC2759692 - UNIT 17, 18, 19, 20, 21 AND 22 FROM PHOENIX TAXI RANK NO.86 IN PHOENIX PLAZA, PICK UP PASSENGERS, LEFT TO PARTHENON PICK UP PASSENGERS, RIGHT TO PHOENIX HIGHWAY PICK UP PASSENGERS, LEFT TO STANMORE DRIVE PICK UP PASSENGERS, LEFT TO GROVE END DRIVE PICK UP PASSENGERS, LEFT TO RUDMORE DRIVE PICK UP PASSENGERS, LEFT TO FORESTHAVEN DRIVE PICK UP PASSENGERS, RIGHT TO VIEWHAVEN DRIVE PICK UP PASSENGERS, LEFT TO JG CHAMPION PICK UP PASSENGERS, LEFT TO CANEHAVEN DRIVE PICK UP PASSENGERS, LEFT TO FOREST HAVEN DRIVE PICK UP PASSENGERS, LEFT TO CANEHAVEN DRIVE PICK UP PASSENGERS, LEFT TO FOREST HAVEN DRIVE PICK UP PASSENGERS, LEFT TO CANEHAVEN DRIVE PICK UP PASSENGERS, LEFT TO FOREST HAVEN DRIVE PICK UP PASSENGERS, LEFT TO CANEHAVEN DRIVE PICK UP PASSENGERS, LEFT TO FOREST HAVEN DRIVE PICK UP PASSENGERS, LEFT TO CANEHAVEN DRIVE PICK UP PASSENGERS, LEFT TO FOREST HAVEN DRIVE PICK UP PASSENGERS, LEFT TO CANEHAVEN DRIVE PICK UP PASSENGERS, LEFT TO FOREST HAVEN DRIVE PICK UP PASSENGERS, LEFT TO CANEHAVEN DRIVE PICK UP PASSENGERS, LEFT TO FOREST HAVEN DRIVE PICK UP PASSENGERS, LEFT TO CANEHAVEN DRIVE PICK UP PASSENGERS, LEFT TO FOREST HAVEN DRIVE PICK UP PASSENGERS, RIGHT TO HANNAFORD DRIVE PICK UP PASSENGERS, RIGHT TO PHOENIX HIGHWAY, PICK UP PASSENGERS, LEFT TO LONGCROFT, RIGHT TO PANDORA ROAD TO PHOENIX TAXI RANK IN PHOENIX PLAZA.			

transport GAZETTE Department: LGKZNG23-2019-SEP Transport **REGION: ALL** Province of KwaZulu-Natal KZPRERC2759741 - PHOENIX TO VERULAM FROM PHOENIX PLAZA TAXI RANK NO.86 TOPHOENIX HIGHWAY PCIK UP PASSENGER, TO RANK NO.103 PICK UP PASSENGERS, RIGHT TO WHITEHOUSE PICK UP POINT, PICK UP PASSENGERS CONTINUE TO MT EDGECOMBE PICK UP POINT PICK UP PASSENGERS CONTINUE ON R103, LEFT TO M27 (JABU NGCOBO DRIVE) INTO IRELAND STREET VERULAM AND RETURN ON THE SAME ROUTE. 12.8 PHOENIX TO VERULAM (ALTERNATIVE ROUTE) FROM PHOENIX TAXI RANK NO.86 PICK UP PASSENGERS LEFT TO PEGASUS STREET PICK UP PASSENGERS LEFT TO PHOENIX HIGHWAY PCIK UP PASSENGERS RIGHT TO INDUSTRIAL PARK PICK UP PASSENGERS, RIGHT TO FERNHAM DRIVE PICK UP PASSENGERS, LEFT TO LENHAM DRIVE PICK UP PASSENGERS, LEFT TO JG CHAMPION DRIVE PICK UP PASSENGERS, LEFT TO R102 (GOPALAL HURBANS) RIGHT TO M27, LEFT RO IRELNAD STREET TAXI RANK IN VERULAM. FROM IRELAND STREET TAXI RANK IN VERULAM, INTO M27 (JABU NGCOBO) RIGHT TO OLD MAIN ROAD, RIGHT TO PHOENIX PLAZA TAXI RANK IN PHOENIX PLAZA. KZPRERC2759790 - PHOENIX TO MT EDGECOMBE FROM PHOENIX TAXI RANK NO.86 IN PHOENIX PLAZA PICK UP PASSENGERS LEFT TO PANDORA STREET PICK UP PASSENGERS LEFT TO PARTHENON PICK UP PASSENGERS RIGHT TO PHOENIX HIGHWAY PICK UP PASSENGERS RIGHT TO RI02, LEFT TO SIPHOSETHU ROAD, LEFT TO FLANDERS DRIVE TO FLANDERS MALL IN MT. EDGECOMBE AND RETURN TO PHOENIX PLAZA TAXI RANK NO.86 IN PHOENIX PLAZA ON THE SAME ROUTE. 12.9 KZPRERC2759839 - PHOENIX TO DURBAN FROM PHOENIX TAXI RANK NO.86 IN PHOENIX PLAZA PICK UP PASSENGERS, LEFT TO PANDORA STREET PICK UP PASSENGERS, LEFT TO PARTHENON PICK UP PASSENGERS, RIGHT TOPHOENIX HIGHWAY PICK UP PASSENGERS, RIGHT TO R102, LEFT TO SIPHOSETHU ROAD, LEFT TO FLANDERS DRIVE, INTO M41, RIGHT INTO BRAMFISHER ROAD, LEFT TO SOLDIERS WAY LEFT TO DENNIS HURLEY STREET, LEFT TO INGCUCE STREET, LEFT TO A B XUMA STREET INTO RANK NO.79 IN DURBAN. RANK 39 IN DURBAN 12.10 FROM BRAMFISHER ROAD LEFT TO GREY STREET LEFT TO PRINCE EDWARD STREET TO RANK NO.39 IN DURBAN AND RETURN TO PHOENIX. RANK 57 IN DURBAN FROM JULIUS NYERERE AVENUE RIGHT TO MARKET ROAD RIGHT TO JOHANNES NKOSI STREET TO RANK 57 IN DURBAN AND RETURN TO PHOENIX. RANK 250 IN DURBAN FROM BRAMFISHER ROAD INTO DAVID WEBSTER STREET RIGHT TO JULIUS NYERERE AVENUE, RIGHT TO MARKET ROAD TAXI RANKNO.250 AND RETURN TO PHOENIX

		<b>transport</b> Department: Transport Province of KwaZulu-Natal		GAZETTE LGKZNG23-2019-SEP REGION: ALL
1)	Application Nun	<b>ber:</b> APP0115493	2)	Gazette Number: LGKZNG23-2019-SEP
3)	ID NO. 2001/003	OICE DECISION 1119CC 476/23 OENIX TAXI ASSOCIATION	4)	Applicant Address: 90 BRAYFORD AVENUE PHOENIX KWAZULU NATAL 4068
5)	Existing Licence ID NO. NOT APP	e Holder: NOT APPLICABLE LICABLE	6)	Existing Licence Holder Address: NOT APPLICABLE
7)	Type of applicat	ion: NEW OPERATING LICENCE	8)	Operating Licence Number: 1268100
9)	Vehicle Type: M	INIBUS	10)	1 X 14 (SEATED) + 0 (STANDING)
11)	Region: GREAT	ER NORTH		
12.1	FROM PHOENIX PHOENIX HIGHW PASSENGERS, L UP PASSENGER	IAY, PICK UP PASSENGERS, RIGHT TO LONG BURY EFT TO FERNHAM DRIE, PICK UP PASSENGERS INT	ASSENGERS, LE , PICK UP PASSE TO INDUSTRIAL P ERS RIGHT TO PH	FT TO LONGCROFT ROAD, PICK UP PASSENGERS, RIGHT TO NGERS, CROSS PHOENIX HIGHWAY TO LENHAM DRIVE PICK UP ARK DRIVE PICK UP PASSENGERS LEFT TO HUNSLET DRIVE PICK IOENIX HIGHWAY, PICK UP PASSENGERS TO HILLHEAD DRIVE
12.2	KZPRERC2759447 - INNER CIRCLE UNIT 1, 2, 3, 4, 7 AND 8 FROM PHOEMIX TAXI RANK NO.86, LEFT TO LONGCROFT PICK UP PASSENGERS, RIGHT TO PHOENIX HIGHWAY PICK UP PASSENGERS, RIGHT TO RIDGECRORT DRIVE PICK UP PASSENGERS, RIGHT TO LONGBURRY DRIVE PICK UP PASSENGERS, LEFT TO CROFTBURY DRIVE PICK UP PASSENGERS, LEFT TO EASTBURY DRIVE PICK UP PASSENGERS, RIGHT TO WHITE HOUSE SHOPPING CENTRE INTO R103 LEFT INTO PHOENIX HIGHWAY, LEFT TO GREENBURY DRIVE, LEFT TO DALEVIEW DRIVE, LEFT TO STONEBRIDGE DRIVE, LEFT TO RISEGATE DRIVE, LEFT TO STONEBRIDGE DRIVE AGAIN, RIGHT TO GREENBURY DRIVE, LEFT TO TOWER ROAD, LEFT TO CARDINAL ROAD, RIGHT TO STONEBRIDGE DRIVE, LEFT TO ACARA STREET, LEFT TO STONEBRIDGE DRIVE, LEFT TO PHOENIX HIGHWAY, RIGHT TO PHOENIX PLAZA TAXI RANK NO.86.			
12.3	KZPRERC2759496 - INNER CIRCLE UNIT 1, 2, 3, 4, 5, 6, 7, 8, 9, 10, 11, 12 AND 13 FROM PHOENIX TAXI RANK NO. 86 TO PANDORA ROAD, RIGHT TO LONGCROFT PICK UP PASSENGERS, RIGHT TO LONGBURY DRIVE PICK UP PASSENGERS, INTO LENHAM DRIVE PICK UP PASSENGERS, LEFT TO UNETSTONE DRIVE, PICK UP PASSENGERS, LEFT TO BROOKSTONE DRIVE PICK UP PASSENGERS AND RETURN AT THE CLINIC, PICK UP PASSENGERS, LEFT TO FERNHAM DRIVE PICK UP PASSENGERS, LEFT TO PHOENIX INDUTRIAL PARK PICK UP PASSENGERS RIGHT TO PHOENIX HIGHWAY PICK UP PASSENGERS LEFT TO CLAYFIELD DRIVE PICK UP PASSENGERS, LEFT TO CRANBROOK DRIVE PICK UP PASSENGERS, RIGHT TO ROCKFORD DRIVE, LEFT TO REDBURY DRIVE, LEFT TO PHOSIN PLACE PICK UP PASSENGERS, LEFT TO PHOENIX HIGHWAY PICK UP PASSENGERS, RIGHT TO ROBURY DRIVE, LEFT TO RUSTON PLACE PICK UP PASSENGERS, LEFT TO PHOENIX HIGHWAY PICK UP PASSENGERS, RIGHT TO ROBURY DRIVE, LEFT TO RUSTON PLACE PICK UP PASSENGERS, LEFT TO PHOENIX HIGHWAY PICK UP PASSENGERS, RIGHT TO ROBURY DRIVE, LEFT TO RUSTON PLACE PICK UP			
12.4	KZPRERC2759545 - INNER CIRCLE UNTI 13, 14, 15 AND 16 FROM PHOENIX PLAZA TAXI RANK NO.86, RIGHT TO PANDORA STREET PICK UP PASSENGERS, RIGHT TO PHATHEON STREET PICK UP PASSENGERS, RIGHT TO J G CHAMPION DRIVE PICK UP PASSENGERS, RIGHT TO BRAISFORD AVENUE PICK UP PASSENGERS INTO TATFORD AVENUE PICK UP PASSENGERS, LEFT TO RUEFORD AVENUE PICK UP PASSENGERS, LEFT TO SUNFORD AVENUE PIC UP PASSENGERS, RIGHT TO LENHAM DRIVE PICK UP PASSENGERS, LEFT TO NORTHCROFT AVENUE PICK UP PASSENGERS, LEFT TO SUNFORD AVENUE PIC UP PASSENGERS, RIGHT TO LENHAM DRIVE PICK UP PASSENGERS, LEFT TO NORTHCROFT AVENUE PICK UP PASSENGERS LEFT TO AVELLE CRESCENT PICK UP PASSENGERS, RIGHT TO NODELN ROAD PICK UP PASSENGERS, RIGHT TO ESLEEN CRESCENT PICK UP PASSENGERS LEFT TO NORTHCROFT DRIVE PICK UP PASSENGERS, LEFT TO ESLEEN CRESCENT PICK UP PASSENGERS RIGHT TO RUFFLEEN ROAD PICK UP PASSENGERS RIGHT TO LENHAM DRIVE PICK UP PASSENGERS, LEFT TO WESTHAM DRIVE, PICK UP PASSENGERS RIGHT TO HEXHAM ROAD, PICK UP PASSENGERS, LEFT TO IVERHAM ROAD, PICK UP PASSENGERS, RIGHT TO CHIPPENHAM ROAD PICK UP PASSENGERS RIGHT TO HEXHAM ROAD, PICK UP PASSENGERS, AND TURN BACK AT KWAMAMBA STORES ON WESTHAM ROAD, PICK UP PASSENGERS LEFT TO HEXHAM ROAD, PICK UP PASSENGERS AND TURN BACK AT KWAMAMBA STORES RIGHT TO TOTTENHAM PLACE, PICK UP PASSENGERS LEFT TO HEXHAM ROAD, PICK UP PASSENGERS LEFT TO HEXAM, LEFT TO WESTHAM ROAD, PICK UP PASSENGERS LEFT TO HEXHAM ROAD, PICK UP PASSENGERS RIGHT TO HEXHAM, ROAD, PICK UP PASSENGERS LEFT TO HEXAM, LEFT TO TO TOTTENHAM PLACE, PICK UP PASSENGERS LEFT TO HEXHAM ROAD, PICK UP PASSENGERS LEFT TO HEXAM, LEFT TO WESTHAM ROAD PICK UP PASSENGERS LEFT TO HEXHAM ROAD, PICK UP PASSENGERS LEFT TO TO IVECKENAM PLACE PICK UP PASSENGERS LEFT TO HEXAM, LEFT TO WESTHAM ROAD PICK UP PASSENGERS LEFT TO HEXHAM PLACE PICK UP PASSENGERS LEFT TO HEXAM, LEFT TO WESTHAM ROAD PICK UP PASSENGERS LEFT TO HEXHAM PLACE PICK UP PASSENGERS LEFT TO PASSENGERS LEFT TO TO PICK UP PASSENGERS LEFT TO PICK UP PASSENGERS LEFT TO PICK UP PASSENGERS LEFT TO PICK UP PAS			
12.5	KZPRERC2759594 - PALM VIEW ROUTE INNER CIRCLE UNIT 20, 21, 23 AND 25 FROM PHOENIX PLAZA TAXI RANK NO.86 LEFT TO PERGUSUS ROAD PICK UP PASSENGERS, RIGHT TO PHOENIX HIGHWAY PICK UP PASSENGERS, LEFT TO HANNAFORD DRIVE PICK UP PASSENGERS, RIGHT TO CANEHAVEN DRIVE PICK UP PASSENGERS, RIGHT TO 3C CHAMPION DRIVE PICK UP PASSENGERS, LEFT TO PALMVIEW DRIVE PICK UP PASSENGERS, RIGHT TO TRENANCE PARK DRIVE PICK UP PASSENGERS, LEFT TO CENTRAL PARK DRIVE PICK UP PASSENGERS LEFT TO PALMVIEW DRIVE PICK UP PASSENGERS RIGHT TO JG CHAMPION DRIVE PICK UP PASSENGERS, LEFT TO CANEHAVEN DRIVE PICK UP PASSENGERS, LEFT TO ANNAFORD DRIVE PICK UP PASSENGERS RIGHT TO JG CHAMPION DRIVE PICK UP PASSENGERS, LEFT TO LONGCROFT, RIGHT TO PALMVIEW DRIVE PICK UP PASSENGERS RIGHT TO JG CHAMPION DRIVE PICK UP PASSENGERS, LEFT TO CANEHAVEN DRIVE PICK UP PASSENGERS, LEFT TO HANNAFORD DRIVE PICK UP PASSENGERS RIGHT TO DRIVE PICK UP PASSENGERS, LEFT TO PASSENGERS, LEFT TO LONGCROFT, RIGHT TO PALMVIEW DRIVE PICK UP PASSENGERS RIGHT TO JG CHAMPION DRIVE PICK UP PASSENGERS, LEFT TO LONGCROFT, RIGHT TO PALMVIEW DRIVE PICK UP PASSENGERS RIGHT TO JG CHAMPION DRIVE PICK UP PASSENGERS, LEFT TO LONGCROFT, RIGHT TO PALMVIEW DRIVE PICK UP PASSENGERS, RIGHT TO JG CHAMPION DRIVE PICK UP PASSENGERS, LEFT TO LONGCROFT, RIGHT TO PALMVIEW DRIVE PICK UP PASSENGERS, RIGHT TO TO PHOENIX HIGHWAY PICK UP PASSENGERS, LEFT TO LONGCROFT, RIGHT TO PALMVIEW DRIVE PICK UP PASSENGERS, RIGHT TO JCANE			
12.6	KZPRERC2759643 - TERRANCE MANOR ROUTE UNTI 15, 19, 20, 23 AND 24 FROM PHOENIX PLAZA RANK NO.86 PICK UP PASSENGERS, RIGHT TO PANDORA ROAD PICK UP PASSENGERS RIGHT TO PHARTHENON STREET PICK UP PASSENGERS RIGHT TO CHARTFORD DRIVE PICK UP PASSENGERS, RIGHT TO CHARTFORD DRIVE PICK UP PASSENGERS, LEFT TO SUNFORD DRIVE PICK UP PASSENGERS, RIGHT TO ALLENFORD DRIVE PICK UP PASSENGERS, LEFT TO DIPSIDE ROAD PICK UP PASSENGERS, LEFT TO HANNAFORD DRIVE PICK UP PASSENGERS, LEFT TO CANEHAVEN DRIVE PICK UP PASSENGERS, INTO BROOKDALE DRIVE PICKUP PASSENGERS, LEFT TO CARDHAM DRIVE AND RETURN ON CARDHAM DRIVE TO JOIN CRESTBROOK DRIVE, LEFT TO PALMVIEW DRIVE PICK UP PASSENGERS, LEFT TO TENANCE PARK DRIVE PICK UP PASSENGERS, RIGHT TO CENTRAL PARK DRIVE PICKUP PASSENGERS, RIGHT TO PALMVIEW DRIVE PICK UP PASSENGERS, PASSENGERS, RIGHT TO CRESTBROOK DRIVE PICK UP PASSENGERS, RIGHT TO PHOENIX PLAZA.			
12.7	KZPRERC2759692 - UNIT 17, 18, 19, 20, 21 AND 22 FROM PHOENIX TAXI RANK NO.86 IN PHOENIX PLAZA, PICK UP PASSENGERS, LEFT TO PARTHENON PICK UP PASSENGERS, RIGHT TO PHOENIX HIGHWAY PICK UP PASSENGERS, LEFT TO STAMMORE DRIVE PICK UP PASSENGERS, LEFT TO GROVE END DRIVE PICK UP PASSENGERS, LEFT TO RUDMORE DRIVE PICK UP PASSENGERS, LEFT TO FORESTHAVEN DRIVE PICK UP PASSENGERS, RIGHT TO VIEWHAVEN DRIVE PICK UP PASSENGERS, LEFT TO JG CHAMPION PICK UP PASSENGERS, LEFT TO CANEHAVEN DRIVE PICK UP PASSENGERS, LEFT TO FOREST HAVEN DRIVE PICK UP PASSENGERS, LEFT TO FORESTHAVEN DRIVE PICK UP PASSENGERS, LEFT TO FOREST HAVEN DRIVE PICK UP PASSENGERS, LEFT TO FOREST HAVEN DRIVE PICK UP PASSENGERS, LEFT TO FOREST HAVEN DRIVE PICK UP PASSENGERS, LEFT TO FOREST HAVEN DRIVE PICK UP PASSENGERS, LEFT TO FOREST HAVEN DRIVE PICK UP PASSENGERS, LEFT TO FOREST HAVEN DRIVE PICK UP PASSENGERS, LEFT TO FOREST HAVEN DRIVE PICK UP PASSENGERS, LEFT TO DENDERT DRIVE PICK UP PASSENGERS, LEFT TO FOREST HAVEN DRIVE PICK UP PASSENGERS, RIGHT TO HANNAFORD DRIVE PICK UP PASSENGERS, RIGHT TO PHOENIX HIGHWAY, PICK UP PASSENGERS, LEFT TO LONGCROFT, RIGHT TO PANDORA ROAD TO PHOENIX TAXI RANK IN PHOENIX PLAZA.			

transport GAZETTE Department: LGKZNG23-2019-SEP Transport **REGION: ALL** Province of KwaZulu-Natal KZPRERC2759741 - PHOENIX TO VERULAM FROM PHOENIX PLAZA TAXI RANK NO.86 TOPHOENIX HIGHWAY PCIK UP PASSENGER, TO RANK NO.103 PICK UP PASSENGERS, RIGHT TO WHITEHOUSE PICK UP POINT, PICK UP PASSENGERS CONTINUE TO MT EDGECOMBE PICK UP POINT PICK UP PASSENGERS CONTINUE ON R103, LEFT TO M27 (JABU NGCOBO DRIVE) INTO IRELAND STREET VERULAM AND RETURN ON THE SAME ROUTE. 12.8 PHOENIX TO VERULAM (ALTERNATIVE ROUTE) FROM PHOENIX TAXI RANK NO.86 PICK UP PASSENGERS LEFT TO PEGASUS STREET PICK UP PASSENGERS LEFT TO PHOENIX HIGHWAY PCIK UP PASSENGERS RIGHT TO INDUSTRIAL PARK PICK UP PASSENGERS, RIGHT TO FERNHAM DRIVE PICK UP PASSENGERS, LEFT TO LENHAM DRIVE PICK UP PASSENGERS, LEFT TO JG CHAMPION DRIVE PICK UP PASSENGERS, LEFT TO R102 (GOPALAL HURBANS) RIGHT TO M27, LEFT RO IRELNAD STREET TAXI RANK IN VERULAM. FROM IRELAND STREET TAXI RANK IN VERULAM, INTO M27 (JABU NGCOBO) RIGHT TO OLD MAIN ROAD, RIGHT TO PHOENIX PLAZA TAXI RANK IN PHOENIX PLAZA. KZPRERC2759790 - PHOENIX TO MT EDGECOMBE FROM PHOENIX TAXI RANK NO.86 IN PHOENIX PLAZA PICK UP PASSENGERS LEFT TO PANDORA STREET PICK UP PASSENGERS LEFT TO PARTHENON PICK UP PASSENGERS RIGHT TO PHOENIX HIGHWAY PICK UP PASSENGERS RIGHT TO RI02, LEFT TO SIPHOSETHU ROAD, LEFT TO FLANDERS DRIVE TO FLANDERS MALL IN MT. EDGECOMBE AND RETURN TO PHOENIX PLAZA TAXI RANK NO.86 IN PHOENIX PLAZA ON THE SAME ROUTE. 12.9 KZPRERC2759839 - PHOENIX TO DURBAN FROM PHOENIX TAXI RANK NO.86 IN PHOENIX PLAZA PICK UP PASSENGERS, LEFT TO PANDORA STREET PICK UP PASSENGERS, LEFT TO PARTHENON PICK UP PASSENGERS, RIGHT TOPHOENIX HIGHWAY PICK UP PASSENGERS, RIGHT TO R102, LEFT TO SIPHOSETHU ROAD, LEFT TO FLANDERS DRIVE, INTO M41, RIGHT INTO BRAMFISHER ROAD, LEFT TO SOLDIERS WAY LEFT TO DENNIS HURLEY STREET, LEFT TO INGCUCE STREET, LEFT TO A B XUMA STREET INTO RANK NO.79 IN DURBAN. RANK 39 IN DURBAN 12.10 FROM BRAMFISHER ROAD LEFT TO GREY STREET LEFT TO PRINCE EDWARD STREET TO RANK NO.39 IN DURBAN AND RETURN TO PHOENIX. RANK 57 IN DURBAN FROM JULIUS NYERERE AVENUE RIGHT TO MARKET ROAD RIGHT TO JOHANNES NKOSI STREET TO RANK 57 IN DURBAN AND RETURN TO PHOENIX. RANK 250 IN DURBAN FROM BRAMFISHER ROAD INTO DAVID WEBSTER STREET RIGHT TO JULIUS NYERERE AVENUE, RIGHT TO MARKET ROAD TAXI RANKNO.250 AND RETURN TO PHOENIX

		<b>transport</b> Department: Transport Province of KwaZulu-Natal		GAZETTE LGKZNG23-2019-SEP REGION: ALL
1)	Application Nur	nber: APP0115497	2)	Gazette Number: LGKZNG23-2019-SEP
3)	Applicant: S KH ID NO. 5509095 <sup>-</sup> Association: PH		4)	Applicant Address: 27 SIVLEN PLACE LENHAM PHOENIX 4068
5)	Existing Licence ID NO. NOT APP	e Holder: NOT APPLICABLE PLICABLE	6)	Existing Licence Holder Address: NOT APPLICABLE
7)	Type of applicat	ion: NEW OPERATING LICENCE	8)	Operating Licence Number: 1259334
9)	Vehicle Type: M	INIBUS	10)	1 X 15 (SEATED) + 0 (STANDING)
11)	Region: GREAT	ER NORTH		
12.1	KZPRERC2759398 - PHOENIX INNER CIRCLE ROUTE UNIT 1 – UNIT 13 FROM PHOENIX TAXI RANK NO.86 INTO PANDORA ROAD, PICK UP PASSENGERS, LEFT TO LONGCROFT ROAD, PICK UP PASSENGERS, RIGHT TO PHOENIX HIGHWAY, PICK UP PASSENGERS, RIGHT TO LONG BURY, PICK UP PASSENGERS, CROSS PHOENIX HIGHWAY TO LENHAM DRIVE PICK UP PASSENGERS, LEFT TO FERNHAM DRIE, PICK UP PASSENGERS INTO INDUSTRIAL PARK DRIVE PICK UP PASSENGERS LEFT TO HUNSLET DRIVE PICK UP PASSENGERS, RIGHT TO ABERDARE DRIVE PICK UP PASSENGERS RIGHT TO PHOENIX HIGHWAY, PICK UP PASSENGERS TO HILLHEAD DRIVE RIGHT TO WHITE HOUSE AND RETURN TO PHOENIX ON THE SAME ROUTE.			
12.2	FROM PHOEMIX RIDGECRORT D PASSENGERS, I CENTRE INTO R RISEGATE DRIV STONEBRIDGE PLAZA TAXI RAN	RIVE PICK UP PASSENGERS, RIGHT TO LONGBURRY DRI LEFT TO EASTBURY DRIVE PICK UP PASSENGERS, RIGHT 103 LEFT INTO PHOENIX HIGHWAY, LEFT TO GREENBURY E, LEFT TO STONEBRIDGE DRIVE AGAIN, RIGHT TO GREE DRIVE, LEFT TO ACARA STREET, LEFT TO STONEBRIDGE IK NO.86.	VE PICK UF TO WHITE Y DRIVE, LE NBURY DF DRIVE, LE	IGHT TO PHOENIX HIGHWAY PICK UP PASSENGERS, RIGHT TO P PASSENGERS, LEFT TO CROFTBURY DRIVE PICK UP E HOUSE SHOPPING CENTRE. FROM WHITE HOUSE SHOPPING EFT TO DALEVIEW DRIVE, LEFT TO STONEBRIDGE DRIVE, LEFT TO RIVE, LEFT TO TOWER ROAD, LEFT TO CARDINAL ROAD, RIGHT TO FT TO PHOENIX HIGHWAY, RIGHT TO PANDORA INTO PHOENIX
12.3	FROM PHOENIX PASSENGERS, I UP PASSENGEF INDUTRIAL PAR TO CRANBROOK	NTO LENHAM DRIVE PICK UP PASSENGERS, LEFT TO WH IS AND RETURN AT THE CLINIC, PICK UP PASSENGERS, L K PICK UP PASSENGERS RIGHT TO PHOENIX HIGHWAY P ( DRIVE PICK UP PASSENGERS, RIGHT TO ROCKFORD DF	CROFT PIC IETSTONE .EFT TO FE ICK UP PA RIVE, LEFT	K UP PASSENGERS, RIGHT TO LONGBURY DRIVE PICK UP DRIVE, PICK UP PASSENGERS, LEFT TO BROOKSTONE DRIVE PICK RNHAM DRIVE PICK UP PASSENGERS, LEFT TO PHOENIX SSENGERS LEFT TO CLAYFIELD DRIVE PICK UP PASSENGERS, LEF TO REDBURY DRIVE, LEFT TO RUSTON PLACE PICK UP NTO WHITE HOUSE AND RETURN ON THE SAME ROUTE.
12.4	PASSENGERS, LEFT TO PHOENIX HIGHWAY PICK UP PASSENGERS, RIGHT TO R103 INTO WHITE HOUSE AND RETURN ON THE SAME ROUTE. KZPRERC2759545 - INNER CIRCLE UNTI 13, 14, 15 AND 16 FROM PHOENIX PLAZA TAXI RANK NO.86, RIGHT TO PANDORA STREET PICK UP PASSENGERS, RIGHT TO PHATHEON STREET PICK UP PASSENGERS, RIGHT TO J G CHAMPION DRIVE PICK UP PASSENGERS, RIGHT TO BRAISFORD AVENUE PICK UP PASSENGERS INTO TATFORD AVENUE PICK UP PASSENGERS, LEFT TO RUEFORD AVENUE PICK UP PASSENGERS, RIGHT TO BRAISFORD AVENUE PICK UP PASSENGERS, RIGHT TO LENHAM DRIVE PICK UP PASSENGERS, LEFT TO NUFFORD AVENUE PICK UP PASSENGERS, RIGHT TO AVELUE PICK UP PASSENGERS, RIGHT TO LENHAM DRIVE PICK UP PASSENGERS, LEFT TO NORTHCROFT AVENUE PICK UP PASSENGERS LEFT TO AVELEN CRESCENT PICK UP PASSENGERS, RIGHT TO LENHAM DRIVE PICK UP PASSENGERS, RIGHT TO ESLEEN CRESCENT PICK UP PASSENGERS LEFT TO NORTHCROFT DRIVE PICK UP PASSENGERS, LEFT TO ESLEEN CRESCENT PICK UP PASSENGERS RIGHT TO RUFFLEEN ROAD PICK UP PASSENGERS RIGHT TO LENHAM DRIVE PICK UP PASSENGERS, LEFT TO WESTHAM DRIVE, PICK UP PASSENGERS RIGHT TO HEXHAM ROAD PICK UP PASSENGERS AND TURN BACK AT KWAMAMBA STORES ON WESTHAM ROAD, PICK UP PASSENGERS RIGHT TO HEXHAM ROAD, PICK UP PASSENGERS AND TURN BACK AT KWAMAMBA STORES ON WESTHAM ROAD, PICK UP PASSENGERS LEFT TO HEXHAM ROAD PICK UP PASSENGERS NOT DURN BACK AT KWAMAMBA STORES RIGHT TO TTENHAM PLACE, PICK UP PASSENGERS LEFT TO HEXHAM ROAD PICK UP PASSENGERS AND TURN BACK AT KWAMAMBA STORES ON WESTHAM ROAD, PICK UP PASSENGERS LEFT TO HEXHAM ROAD PICK UP PASSENGERS AND TURN BACK AT KWAMABA STORES RIGHT TO TTENHAM PLACE, PICK UP PASSENGERS LEFT TO HEXHAM ROAD PICK UP PASSENGERS LEFT TO BACKSFERN ROAD, PICK UP PASSENGERS RIGHT TO TTENHAM PLACE, PICK UP PASSENGERS LEFT TO HEXHAM ROAD PICK UP PASSENGERS LEFT TO HEXHAM, LEFT TO TO WESTHAM ROAD PICK UP PASSENGERS, LEFT TO LENHAM PICK UP PASSENGERS RIGHT TO JG CHAMPION DRIVE PICK UP PASSENGERS LEFT TO HEXHAM ROAD PICK UP PASSENGERS, LEFT TO LENHAM PICK UP PASSENGERS RIGHT TO JG CHAMPION DRIVE			
12.5	FROM PHOENIX LEFT TO HANNA PASSENGERS, I DRIVE PICK UP CANEHAVEN DF	FORD DRIVE PICK UP PASSENGERS, RIGHT TO CANEHA LEFT TO PALMVIEW DRIVE PICK UP PASSENGERS, RIGHT	K UP PASS VEN DRIVE TO TRENA NGERS RIG PICK UP F	
12.6	FROM PHOENIX UP PASSENGEF DRIVE PICK UP HANNAFORD DF LEFT TO CARDH TO TENANCE P/ PASSENGERS, I PICK UP PASSE	IS RIGHT TO CHARTFORD DRIVE PCICK UP PASSENGERS PASSENGERS, RIGHT TO ALLENFORD DRIVE PICK UP PAS IVE PICK UP PASSENGERS, LEFT TO CANEHAVEN DRIVE IAM DRIVE AND RETURN ON CARDHAM DRIVE TO JOIN CI NRK DRIVE PICK UP PASSENGERS, RIGHT TO CENTRAL P, RIGHT TO CRESTBROOK DRIVE PICK UP PASSENGERS, LI	ANDORA RO S, RIGHT TO SSENGERS PICK UP F RESTBROO ARK DRIVE EFT TO BR GERS, RIGH	OAD PICK UP PASSENGERS RIGHT TO PHARTHENON STREET PICK O CHARTFORD DRIVE PICK UP PASSENGERS, LEFT TO SUNFORD S, LEFT TO DIPSIDE ROAD PICK UP PASSENGERS, LEFT TO PASSENGERS, INTO BROOKDALE DRIVE PICKUP PASSENGERS, S NO DRIVE, LEFT TO PALMVIEW DRIVE PICK UP PASSENGERS, LEFT E PICKUP PASSENGERS, RIGHT TOPALMVIEW DRIVE PICKUP OOKDALE DRIVE PICK UP PASSENGERS TO CANEHAVEN DRIVE IT TO PHOENIX HIGHWAY, PICK UP PASSENGERS, LEFT TO NIX PLAZA.
12.7	FROM PHOENIX HIGHWAY PICK RUDMORE DRIV PASSENGERS, I PICK UP PASSE HANNAFORD DF	UP PASSENGERS, LEFT TO STANMORE DRIVE PICK UP PA E PICK UP PASSENGERS, LEFT TO FORESTHAVEN DRIVE LEFT TO JG CHAMPION PICK UP PASSENGERS, LEFT TO C NGERS, LEFT TO CANEHAVEN DRIVE PICK UP PASSENGE	ASSENGEF PICK UP F CANEHAVE RS, LEFT	TO PARTHENON PICK UP PASSENGERS, RIGHT TO PHOENIX 85, LEFT TO GROVE END DRIVE PICK UP PASSENGERS, LEFT TO PASSENGERS, RIGHT TO VIEWHAVEN DRIVE PICK UP IN DRIVE PICK UP PASSENGERS, LEFT TO FOREST HAVEN DRIVE TO FOREST HAVEN DRIVE PICK UP PASSENGERS, RIGHT TO PASSENGERS, LEFT TO LONGCROFT, RIGHT TO PANDORA ROAD

transport GAZETTE Department: LGKZNG23-2019-SEP Transport **REGION: ALL** Province of KwaZulu-Natal KZPRERC2759741 - PHOENIX TO VERULAM FROM PHOENIX PLAZA TAXI RANK NO.86 TOPHOENIX HIGHWAY PCIK UP PASSENGER, TO RANK NO.103 PICK UP PASSENGERS, RIGHT TO WHITEHOUSE PICK UP POINT, PICK UP PASSENGERS CONTINUE TO MT EDGECOMBE PICK UP POINT PICK UP PASSENGERS CONTINUE ON R103, LEFT TO M27 (JABU NGCOBO DRIVE) INTO IRELAND STREET VERULAM AND RETURN ON THE SAME ROUTE. 12.8 PHOENIX TO VERULAM (ALTERNATIVE ROUTE) FROM PHOENIX TAXI RANK NO.86 PICK UP PASSENGERS LEFT TO PEGASUS STREET PICK UP PASSENGERS LEFT TO PHOENIX HIGHWAY PCIK UP PASSENGERS RIGHT TO INDUSTRIAL PARK PICK UP PASSENGERS, RIGHT TO FERNHAM DRIVE PICK UP PASSENGERS, LEFT TO LENHAM DRIVE PICK UP PASSENGERS, LEFT TO JG CHAMPION DRIVE PICK UP PASSENGERS, LEFT TO R102 (GOPALAL HURBANS) RIGHT TO M27, LEFT RO IRELNAD STREET TAXI RANK IN VERULAM. FROM IRELAND STREET TAXI RANK IN VERULAM, INTO M27 (JABU NGCOBO) RIGHT TO OLD MAIN ROAD, RIGHT TO PHOENIX PLAZA TAXI RANK IN PHOENIX PLAZA. KZPRERC2759790 - PHOENIX TO MT EDGECOMBE FROM PHOENIX TAXI RANK NO.86 IN PHOENIX PLAZA PICK UP PASSENGERS LEFT TO PANDORA STREET PICK UP PASSENGERS LEFT TO PARTHENON PICK UP PASSENGERS RIGHT TO PHOENIX HIGHWAY PICK UP PASSENGERS RIGHT TO RI02, LEFT TO SIPHOSETHU ROAD, LEFT TO FLANDERS DRIVE TO FLANDERS MALL IN MT. EDGECOMBE AND RETURN TO PHOENIX PLAZA TAXI RANK NO.86 IN PHOENIX PLAZA ON THE SAME ROUTE. 12.9 KZPRERC2759839 - PHOENIX TO DURBAN FROM PHOENIX TAXI RANK NO.86 IN PHOENIX PLAZA PICK UP PASSENGERS, LEFT TO PANDORA STREET PICK UP PASSENGERS, LEFT TO PARTHENON PICK UP PASSENGERS, RIGHT TOPHOENIX HIGHWAY PICK UP PASSENGERS, RIGHT TO R102, LEFT TO SIPHOSETHU ROAD, LEFT TO FLANDERS DRIVE, INTO M41, RIGHT INTO BRAMFISHER ROAD, LEFT TO SOLDIERS WAY LEFT TO DENNIS HURLEY STREET, LEFT TO INGCUCE STREET, LEFT TO A B XUMA STREET INTO RANK NO.79 IN DURBAN. RANK 39 IN DURBAN 12.10 FROM BRAMFISHER ROAD LEFT TO GREY STREET LEFT TO PRINCE EDWARD STREET TO RANK NO.39 IN DURBAN AND RETURN TO PHOENIX. RANK 57 IN DURBAN FROM JULIUS NYERERE AVENUE RIGHT TO MARKET ROAD RIGHT TO JOHANNES NKOSI STREET TO RANK 57 IN DURBAN AND RETURN TO PHOENIX. RANK 250 IN DURBAN FROM BRAMFISHER ROAD INTO DAVID WEBSTER STREET RIGHT TO JULIUS NYERERE AVENUE, RIGHT TO MARKET ROAD TAXI RANKNO.250 AND RETURN TO PHOENIX

		<b>transport</b> Department: Transport Province of KwaZulu-Natal		GAZETTE LGKZNG23-2019-SEP REGION: ALL
1)	Application Nun	nber: APP0115498	2)	Gazette Number: LGKZNG23-2019-SEP
3)	Applicant: SHAN ID NO. 78111653 Association: KW		4)	Applicant Address: P.O BOX 35205 PINETOWN 3610
5)	Existing Licence ID NO. NOT APP	B Holder: NOT APPLICABLE PLICABLE	6)	Existing Licence Holder Address: NOT APPLICABLE
7)	Type of applicat	ion: NEW OPERATING LICENCE	8)	Operating Licence Number: LGKZN1503000643
9)	Vehicle Type: M	INIBUS	10)	1 X 15 (SEATED) + 0 (STANDING)
11)	Region: DURBA	NWEST		
12.1	FROM KWANDEI INTO THE M1, PI TURN RIGHT INT KWANDENGEZI ROAD, TURN LE SHEPSTONE RC	ROCEED INTO AND ALONG RICHMOND ROAD, INTO WE 'O ANDERSON STREET TAXI RANK IN PINETOWN, AND TO NEW GERMANY AND RETURN: FROM KWANDENGE FT INTO THE M1, PROCEED INTO AND ALONG RICHMC	ESTMEAD AND RETURN TO EZI TAXI RANK ND ROAD, IN ERSON STREE	RICHMOND ROAD (MR518 WHICH BECOMES MR468), TURN LEFT D BACK INTO RICHMOND ROAD, INTO AND ALONG OLD MAIN ROAD, KWANDENGEZI TAXI RANK AND RETURN USING THE SAME ROUTE. IN TOM-TOM ROAD, RIGHT INTO AND ALONG OLD RICHMOND TO AND ALONG OLD MAIN ROAD, INTO CROMPTON STREET, INTO ET TAXI RANK ALONG CROMPTON STREET, LAUTH ROAD, GLENUGIE TAXI RANK USING THE SAME ROUTE.
12.2	FROM KWANDEI HIGHWAY IN AN WARWICK AVEN TAXI RANK GEN 2.2 FROM KWAN LEFT INTO M1, F WESTERN FREE RUSSEL STREE	EASTERLY DIRECTION AND PROCEED INTO GRIMSBY IUE, INTO ALICE STREET, LEFT INTO LEOPOLD STREE ERALLY ALONG THE SAME ROOUTE IN THE OPPOSITE DENGEZI TAXI RANK IN TOM-TOM ROAD, RIGHT INTO PROCEED INTO AND ALONG RICHMOND ROAD TO THE WAY (EAST) INTO OLD DUTCH ROAD, INTO ALICE STR	r Road, Into T and Proce Direction. And Along On-Ramp to Reet, Into Sc	MAIN ROAD, INTO THE M1 WHICH BEBOMCES HIGGINSON SOUTH COAST ROAD, INTO M7, INTO UMBILO ROAD, INTO ED TO CANNONGATE TAXI RANK, AND RETURN TO KWANDE-NGEZI OLD RICHMOND ROAD (MR518 WHICH BECOMES MR468), TURN THE N3, TURN RIGHT ONTO THE N3 AND PROCEED ALONG THE ILDIERS' WAY, RIGHT INTO QUEEN STREET, INTO PINE STREET, INT AXI RANK, AND RETURN TO KWANDE-NGEZI TAXI RANK GENERALL'

		<b>transport</b> Department: Transport <b>Province of KwaZulu-Natal</b>		GAZETTE LGKZNG23-2019-SEP REGION: ALL
1)	Application Nun	nber: APP0115513	2)	Gazette Number: LGKZNG23-2019-SEP
3)	Applicant: LB M ID NO. 65111155 Association: KW		4)	Applicant Address: P.O BOX 13176 KWANDENGEZI KWAZULU NATAL 3607
5)	Existing Licence ID NO. NOT APP	• Holder: NOT APPLICABLE LICABLE	6)	Existing Licence Holder Address: NOT APPLICABLE
7)	Type of applicat	ion: NEW OPERATING LICENCE	8)	Operating Licence Number: NOTAVAILABLE
9)	Vehicle Type: M	INIBUS	10)	1 X 0 (SEATED) + 15 (STANDING)
11)	Region: DURBA	N WEST		
12.1	FROM KWANDEI HIGHWAY IN AN WARWICK AVEN TAXI RANK GEN 2.2 FROM KWAN LEFT INTO M1, F WESTERN FREE RUSSEL STREE	EASTERLY DIRECTION AND PROCEED INTO GRIMS UE, INTO ALICE STREET, LEFT INTO LEOPOLD STR FRALLY ALONG THE SAME ROOUTE IN THE OPPOS DENGEZI TAXI RANK IN TOM-TOM ROAD, RIGHT IN 'ROCEED INTO AND ALONG RICHMOND ROAD TO WAY (EAST) INTO OLD DUTCH ROAD, INTO ALICE S	SBY ROAD, INTO EET AND PROCE TE DIRECTION. TO AND ALONG ( THE ON-RAMP TO STREET, INTO SO	MAIN ROAD, INTO THE M1 WHICH BEBOMCES HIGGINSON SOUTH COAST ROAD, INTO M7, INTO UMBILO ROAD, INTO IED TO CANNONGATE TAXI RANK, AND RETURN TO KWANDE-NGEZI DLD RICHMOND ROAD (MR518 WHICH BECOMES MR468), TURN THE N3, TURN RIGHT ONTO THE N3 AND PROCEED ALONG THE LDIERS' WAY, RIGHT INTO QUEEN STREET, INTO PINE STREET, INT AXI RANK, AND RETURN TO KWANDE-NGEZI TAXI RANK GENERALL'
12.2	FROM KWANDEI INTO THE M1, PI TURN RIGHT INT KWANDENGEZI ROAD, TURN LE SHEPSTONE RC	ROCEED INTO AND ALONG RICHMOND ROAD, INTO O ANDERSON STREET TAXI RANK IN PINETOWN, A TO NEW GERMANY AND RETURN: FROM KWANDEN FT INTO THE M1, PROCEED INTO AND ALONG RICH	WESTMEAD AND ND RETURN TO IGEZI TAXI RANK IMOND ROAD, IN NDERSON STREE	RICHMOND ROAD (MR518 WHICH BECOMES MR468), TURN LEFT D BACK INTO RICHMOND ROAD, INTO AND ALONG OLD MAIN ROAD, KWANDENGEZI TAXI RANK AND RETURN USING THE SAME ROUTE. IN TOM-TOM ROAD, RIGHT INTO AND ALONG OLD RICHMOND TO AND ALONG OLD MAIN ROAD, INTO CROMPTON STREET, INTO ET TAXI RANK ALONG CROMPTON STREET, LAUTH ROAD, GLENUGIE TAXI RANK USING THE SAME ROUTE.

		transport		GAZETTE
9		Department:		LGKZNG23-2019-SEP
-	Statuter State	Transport <b>Province of KwaZulu-Natal</b>		REGION: ALL
1)	Application Num	nber: APP0115519	2)	Gazette Number: LGKZNG23-2019-SEP
3)	Applicant: ME Z		4)	Applicant Address:
	ID NO. 54012454 Association: VR	133086 YHEID TAXI ASSOCIATION		P O BOX 9511 VRYHEID KWAZULU-NATAL
				3100
5)	Existing Licence ID NO. NOT APP	e Holder: NOT APPLICABLE PLICABLE	6)	Existing Licence Holder Address: NOT APPLICABLE
7)	Type of applicat	ion: NEW OPERATING LICENCE	8)	Operating Licence Number: LGKZN0803000515
9)	Vehicle Type: M		10)	1 X 15 (SEATED) + 0 (STANDING)
11)	Region: ZULULA			
12.1	2207J62207J5000	047989 - BHEKUZULU TO VRYHEID		
	FROM BHEKUZULU TAXI RANK TO VRYHEID PLAZAFROM BHEKUZULU TAXI RANK INTO R69, TURN RIGHT INTO STRETCH CRESCENT, CONTINUE WITH THE SAME ROAD AND JOIN CHURCH STREET, CONTINUE WITH SAME ROAD AND TURN LEFT INTO WEST STREET, CONTINUE WITH THE SAME ROAD AND TURN LEFT INTO STRETCH CRESCENT AND TURN LEFT INTO BHEKUZULU TAXI RANK.			
12.2	2209R32209R300	0047992 - CHARTER SERVICE		
	FROM VRYHEID	TAXI RANK TO POINTS WITHIN THE PROVINCE	OF KWAZULU-NATAI	AND RETURN.
12.3	2100M11000FT10	0047692 - VRYHEID TO WANDERERS & WOLMAR	RANS (WANDERERS	& WOLMARANS)
	STREET, LEFT IN PASSING GREYL	NTO JOUBERT STREET, THEN RIGHT AGAIN INT	O PIENAAR STREET OUR TO JOIN N3 PAS	REET, INTO R34 AND TURN RIGHT INTO N11 INTO LAINGSNEK IN VOLKRUST, THEN CONTINUE WITH R23 PAST STANDERTON, SING HEIDELBERG TURN LEFT TO M2 WEST, TURN INTO RISSIK URG, AND RETURN USING THE SAME ROUTE
12.4	2207J52202DH10	0121011 - VRYHEID TO LADYSMITH		
	FROM VRYHEID PLAZA TAXI RANK INTO CHURCH STREET AND JOIN R34 WITH BECOME R33 CONTINUE WITH SAME ROAD PASS DUNDEE JOIN R602 PASS GLENCOE, CONTINUE WITH THE SAME ROAD AND JOIN N11 AND CONTINUE WITH THE SAME ROAD UNTIL REACHING LADYSMITH TAXI RANK, AND RETURN USING THE SAME ROUTE			
12.5	2207J51205GJ10	176473 - VRYHEID TO JOHANNESBURG		
	PROCEED WITH BETHAL AND JO	R33 AND TURN LEFT INTO N2 CONTINUE WITH IN N17,CONTINUE AND PASS LEANDRA, PROCE INTO RISSIK STREET, INTO DE VILLIERS INTO N	N2 INTO PIET RETIE ED WITH N17, PASS	69 TURN LEFT INTO P34/4 CONTINUE WITH PAULPIETERSBURG F CONTINUE WITH N2 INTO ERMELO, CONTINUE WITH N2 PASS SPRINGS PASS TOLL GATE AND JOIN N3 PROCEED WITH N3 JOIN T TAXI RANK IN JOHANNESBURG RETURN JOURNEY SAME AS
12.6		047693 - VRYHEID PLAZA TAXI RANK TO NONG	OMA	
	FROM VRYHEID R618, PASS NGC ROUTE	PLAZA TAXI RANK INTO STRETCH CRESCENT I DME POLICE STATION THEN TURN RIGHT INTO	ROAD, TURN LEFT IN R66, PROCEED ALON	TO R66, CONTINUE WITH THE SAME ROAD, TURN RIGHT INTO IG R66 INTO NONGOMA TAXI RANK AND RETURN USING THE SAME
12.7	2100M12206YW1	0047695 - VRYHEID PLAZA TAXI RANK TO MAHI	ABATHINI	
				ME ROAD TURN LEFT INTO R66 AND CONTINUE WITH R66, THEN
12.8		O MAHLABATHINI THEN PROCEED TO MASHO 0047696 - VRYHEID PLAZA TAXI RANK TO EMPA		ETURN USING THE SAME ROUTE
-	FROM VRYHEID ROAD, PASS ME	PLAZA TAXI RANK IN VRYHEID INTO STRETCH	CRESCENT, TURN L	EFT INTO EAST STREET INTO R34 AND CONTINUE WITH THE SAME TURN RIGHT INTO EMPANGENI TAXI RANK AND RETURN.
12.9		0047697 - VRYHEID PLAZA TAXI RANK TO DURB	AN	
	PASS GINGINDL AND TURN RIGH INTO UMGENI RO	OVU TILL JOIN N2 PROCEED ALONG N2, PASS I	BALLITO THEN CONT OAD, CONTINUE INT	UE ALONG R34, PASS MELMOTH JOINING R66, PASS ESHOWE, INUE ALONG THE COAST THEN TURN LEFT INTO UMGENI ROAD O NEW MARKET TURN INTO OLD FORT ROAD THEN TURN LEFT
12.10	2100M12100HB1	0047698 - VRYHEID PLAZA TO PONGOLA		
		PLAZA TAXI RANK INTO STRETCH CRESCENT, LEFT INTO N2 AND PROCEED UNTIL REACHING		9, CONTINUE ALONG R69, PASS LOUWSBURG, CONTINUE ALONG NK, AND RETURN.
		EY: SAME AS FORWARD.		
12.11	FROM VRYHEID	0047699 - VRYHEID PLAZA TO PAULPIETTERSBU PLAZA TAXI RANK INTO STRETCH CRESCENT I IT INTO PAULPIETTERSBURG TAXI RANK.		TO R69, TURN LEFT INTO P34/4, CONTINUE WITH THE SAME ROAD
	RETURN.			
	TURN RIGHT INT	PLAZA TAXI RANK, INTO CHURCH STREET, TUP O PAULPIETTERSBURG TAXI RANK AND RETU EY: SAME AS FORWARD JOURNEY.		ET STREET, JOIN R33, CONTINUE WITH THE SAME ROAD AND

		<b>transport</b> Department: Transport Province of KwaZulu-Natal	GAZETTE LGKZNG23-2019-SEP REGION: ALL
12.12	2100M121004P1	0047700 - VRYHEID PLAZA TAXI RANK TO DUNDEE.	
		PLAZA TAXI RANK, TURN RIGHT INTO CHURCH STF RN RIGHT INTO DUNDEE TAXI RANK AND RETURN.	EET, CONTINUE ALONG CHURCH STREET, JOIN R34 BECOMING R33, INTO AND
	RETURN JOURN	EY: SAME AS FORWARD JOURNEY.	
12.13	2207J52207GY1	0121010 - VRYHEID TO NQUTHU.	
	FROM VRYHEID P54,CONTINUE	TAXI RANK INTO CHURCH STREET AND JOIN R34,C WITH THE SAME ROAD AND TURN LEFT INTO NQUTI	ONTINUE WITH THE SAME ROAD AND TURN LEFT AT BLOOD RIVER INTO IU TAXI RANK.
	RETURN JOURN	IEY: SAME AS FORWARD JOURNEY.	
	TURN RIGHT IN		RN LEFT INTO EAST STREET AND JOIN R34 CONTINUE WITH THE SAME ROAD AND DNDLO AND CONTINUE PASS MONDLO AND TURN LEFT INTO P54 CONTINUE WITH
	RETURN JOURN	IEY SAME AS FORWARD JOURNEY.	
12.14	2207J52207EP1	0121012 - VRYHEID TO NKANDLA.	
	BLOODRIVER,C		I R34,CONTINUE WITH THE SAME ROAD AND TURN LEFT INTO P54 AT NTINUE WITH THE SAME ROAD AND TURN RIGHT INTO FORT LUWIS,CONTINUE
	RETURN JOURN	EY: SAME AS FORWARD JOURNEY.	
12.15	2100M12100F51	0047694 - VRYHEID PLAZA TAXI RANK TO NEWCAST	.E.
	FROM VRYHEID RIGHT AND JOII	TAXI RANK INTO CHURCH STREET, INTO R33 TURN VING ALLEN STREET, PROCEED INTO NEWCASTLE 1	RIGHT AT BLOOD RIVER, PASS UTRCHT, THEN TURN LEFT INTO R23 THEN TURN AXI RANK AND RETURN.
	RETURN JOURN	EY: SAME AS FORWARD JOURNEY.	
12.16	KZN601NS10160	- VRYHEID TO ERMELO	
	PROCEED WITH TURN LEFT TO	I R33 AND TURN LEFT INTO N2, CONTINUE WITH N2 I	LEFT INTO R69, TURN LEFT INTO P34/4 CONTINUE WITH PAULPIETERSBURGH NTO PIET RETIEF, CONTINUE WITH N2 INTO ERMELO, VOORTREKKER (N2) AND IAT STREET AND TURN RIGHT, THEN TURN LEFT WITH SLUITER STREET, THEN

		<b>transport</b> Department: Transport Province of KwaZulu-Natal		GAZETTE LGKZNG23-2019-SEP REGION: ALL
1)	Application Nun	nber: APP0115520	2)	Gazette Number: LGKZNG23-2019-SEP
3)	Applicant: DN M ID NO. 60090909 Association: KW		4)	Applicant Address: P O BOX 18284 MKHONTO ROAD AUCKLANDS MARIANHILL KWA-ZULU NATAL 3610
5)	Existing Licence ID NO. NOT APP	e Holder: NOT APPLICABLE LICABLE	6)	Existing Licence Holder Address: NOT APPLICABLE
7)	Type of applicat	ion: NEW OPERATING LICENCE	8)	Operating Licence Number: LGKZN1503000352
9)	Vehicle Type: M	INIBUS TAXI	10)	1 X 9-16 (SEATED) + 0 (STANDING)
11)	Region: DURBA	N WEST		
12.1	2206RK2206RK00048105 - KWANDENGEZI TO PINETOWN FROM KWANDENGEZI TAXI RANK IN TOM-TOM ROAD, RIGHT INTO AND ALONG OLD RICHMOND ROAD (MR518 WHICH BECOMES MR468), TURN LEF INTO THE M1, PROCEED INTO AND ALONG RICHMOND ROAD, INTO WESTMEAD AND BACK INTO RICHMOND ROAD, INTO AND ALONG OLD MAIN RC TURN RIGHT INTO ANDERSON STREET TAXI RANK IN PINETOWN, AND RETURN TO KWANDENGEZI TAXI RANK AND RETURN USING THE SAME ROL KWANDENGEZI TO NEW GERMANY AND RETURN: FROM KWANDENGEZI TAXI RANK IN TOM-TOM ROAD, RIGHT INTO AND ALONG OLD RICHMOND ROAD, TURN LEFT INTO THE M1, PROCEED INTO AND ALONG RICHMOND ROAD, INTO AND ALONG OLD MAIN ROAD, INTO CROMPTON STREET, INT SHEPSTONE ROAD (M32), INTO ESTON ROAD AND PROCEED TO ANDERSON STREET TAXI RANK ALONG CROMPTON STREET, LAUTH ROAD, GLEN ROAD, OLD MAIN ROAD INTO ANDERSON STREET AND RETURN TO KWANDENGEZI TAXI RANK ALONG CROMPTON STREET, LAUTH ROAD, GLEN		D BACK INTO RICHNOND ROAD, INTO AND ALONG OLD MAIN ROAD, KWANDENGEZI TAXI RANK AND RETURN USING THE SAME ROUTE. IN TOM-TOM ROAD, RIGHT INTO AND ALONG OLD RICHMOND TO AND ALONG OLD MAIN ROAD, INTO CROMPTON STREET, INTO ET TAXI RANK ALONG CROMPTON STREET, LAUTH ROAD, GLENUGII	
12.2	FROM KWANDEI HIGHWAY IN AN WARWICK AVEN TAXI RANK GEN 2.2 FROM KWAN LEFT INTO M1, F WESTERN FREE RUSSEL STREE	EASTERLY DIRECTION AND PROCEED INTO GRIMSBY UE, INTO ALICE STREET, LEFT INTO LEOPOLD STREET FRALLY ALONG THE SAME ROOUTE IN THE OPPOSITE DENGEZI TAXI RANK IN TOM-TOM ROAD, RIGHT INTO A ROCEED INTO AND ALONG RICHMOND ROAD TO THE WAY (EAST) INTO OLD DUTCH ROAD, INTO ALICE STR	ROAD, INTO AND PROCE DIRECTION. AND ALONG ON-RAMP TO EET, INTO SO	MAIN ROAD, INTO THE M1 WHICH BEBOMCES HIGGINSON SOUTH COAST ROAD, INTO M7, INTO UMBILO ROAD, INTO ED TO CANNONGATE TAXI RANK, AND RETURN TO KWANDE-NGEZI OLD RICHMOND ROAD (MR518 WHICH BECOMES MR468), TURN I THE N3, TURN RIGHT ONTO THE N3 AND PROCEED ALONG THE JOLIERS' WAY, RIGHT INTO QUEEN STREET, INTO PINE STREET, INT AXI RANK, AND RETURN TO KWANDE-NGEZI TAXI RANK GENERALL'

		sport		GAZETTE	
9	Departr Transpo			LGKZNG23-2019-SEP	
~		e of KwaZulu-Natal		REGION: ALL	
1)	Application Number: APP0	115526	2)	Gazette Number: LGKZNG23-2019-SEP	
3)	Applicant: KW ZWEZWE ID NO. 6911075842080 Association: UMZIMKULU	UNCEDO SERVICE TAXI ASSOCIATION	4)	Applicant Address: IBISI TOWNSHIP ERF251 UMZIMKHULU 3297	
5)	Existing Licence Holder: M ID NO. 4605210111086	N ZWEZWE	6)	Existing Licence Holder Address: P.O. BOX 191 UMZIMKULU KWA-ZULU NATAL 3297	
7)	Type of application: NORM	IAL TRANSFER	8)	Operating Licence Number: LGKZN0503000132	
9) 11)	Vehicle Type: MIDIBUS Region: SISONKE		10)	1 X 21 (SEATED) + 0 (STANDING)	
12.1	3100LL2100D510047050 - UN				
	FROM UMZIMKULU TAXI RANK TURN RIGHT JOIN R56 PASS CLYDESDALE PROCEED AND PASS IBISI TOWNSHIP, RIETVLEI LOCATION PROCEED AND TURN RIGHT JOIN R56 PASS WIMPY, PROCEED JOIN HOPE STREET PROCEED AND TURN LEFT JOIN R56 PASS CEDAVILLE PROCEED AND TURN RIGHT JOIN MARKET STREET TO MATATIELE TAXI RANK AND RETURN ON THE SAME ROUTE.				
12.2	PROCEED AND PASS RIETV	LEI LOCATION PROCEED AND PASS NGQUM	MARHENI JU	CEED PASS CLYDSDALE J.S.S. PROCEED AND PASS IBISI/ SHIP CTION PROCEED AND TURN RIGHT JOIN R56, PASS WIMPY D TAXI RANK AND RETURN ON THE SAME ROUTE.	
12.3	2.3 320AIL12059J10047061 - FROM UMZIMKHULU RIVERSIDE TAXI RANK PASS CREIGHTON JOIN R612 TURN LEFT PROCEED DONNYBROOK TURN RIGHT JOIN R617 PASS BULWER PROCEED TURN LEFT JOIN N3 PASS MOOI RIVER PASS TUGELA TOLL PLAZA PROCEED DONNYBROOK TURN RIGHT HARRISMITH, WARDEN, VILLIERS PLAZA PROCEED AND PASS GROOTVLEI PROCEED AND PASS DE HOEK TOLL PLAZA HEIDELBERG TURN LEFT TO VOLSOORUS TAXI RANK. THERE ARE DROP-OFFS PROCEED AND JOIN N3 PROCEED AND TURN LEFT JOIN M2 TURN LEFT TO CITY DEEP. THERE ARE DROP-OFFS PROCEED JOIN HARROW ROAD THROUGH COMMISSIONER STREET PROCEED AND TURN LEFT JOIN M2 TURN LEFT TO CITY DEEP. THERE ARE DROP-OFFS PROCEED JOIN HARROW ROAD THROUGH COMMISSIONER STREET PROCEED AND TURN LEFT DOI NISSIK STREET PROCEED AND TURN LEFT JOIN M3 PROCEED JOIN HARROW ROAD THROUGH TO (WEST GATE) SELBY, MARTIN STREET. THERE ARE DROP-OFFS PROCEED AND TURN LEFT JOIN M3 PROCEED TURN RIGHT JOIN DE VILLIERS STREET PROCEED AND JOIN BREE STREET. THERE ARE DROP-OFFS PROCEED AND TURN LEFT JOIN RISSIK STREET PROCEED AND TURN LEFT JOIN RISSIK STREET PROCEED TURN RIGHT JOIN DE VILLIERS STREET TURN RIGHT TO (WEST GATE) SELBY, MARTIN STREET. THERE ARE DROP-OFFS PROCEED AND TURN LEFT JOIN RISSIK STREET PROCEED TURN RIGHT JOIN DE VILLIERS STREET TURN RIGHT JOIN BREE STREET. THERE ARE DROP-OFFS PROCEED AND TURN LEFT JOIN RISSIK STREET PROCEED TURN RIGHT JOIN DE VILLIERS STREET TURN LEFT JOIN WANDERERS STREET PROCEED AND TURN LEFT TO JOHANNESBURG PARK CITY RANK.				
12.4	CLYDESDALE PROCEED AN RIGHT TO RIETVLEI TAXI RA LEFT AT MAGALELA JOIN N2	ID PASS IBISI TOWNSHIP PROCEED AND PA NK AND HOSPITAL THERE ARE DROP-OFF #	SS RIETVLE AND PICK-UF TURN RIGH <sup>-</sup>	IMKULU TAXI RANK TURN RIGHT JOIN R56 PROCEED AND PASS I SECONDARY SENIOR SECONDARY SCHOOL PROCEED AND TURN I'S RETURN BACK AND TURN RIGHT JOIN R56 PROCEED ABND TURN I'J JOIN MARCHISON STREET AND CROSS MASGRAVE STREET RN ON THE SAME ROUTE.	
12.5	3100LL3100LL00047956 - UM	ZIMKULU - RIETVLEI			
	PICK-UPS PASS STRAL HOE KWAZULU AND SLOVAS (DR MATUGULU BRIDGE, TO MLC & PICK-UPS) PROCEED & C PICK-UPS) PROCEED TO KW & PICK-UPS) PROCESS AND	K BRANCH (DROP-OFF & PICK-UPS) PROCE OP-OFFS & PICK-UPS) PROCESS TO DUZE & JZANA (DROP-OFFS &PICK-UPS) PROCEED & ROSS ELUCINGWENI BRIDGE TO KOKSHILL ANKOSI STOP (DROP-OFFS & PICK-UPS) PRI	ED TO ELUT & S.DAMOYI AND CROSS STOP (DROF OCESS & PA S. PROCEEL	SDALE PASS MABHOLIDI BRANCH AND THERE ARE DROP-OFFS & HUMENI THERE ARE (DROP-OFFS & PICK-UPS) PROCESS TO THERE ARE (DROP-OFFS & PICK-UPS) PROCEED AND CROSS IBISI LOCATION TO ESIMPINTSHWENI & ESIHLAHLENI (DROP-OFFS P-OFF & PICKUPS) PROCEED TO KWANKOSI STOP (DROP-OFF & SS GRAVE YARD TO PHOLAPAKI & MAHOBE BRANCH (DROP-OFFS D AND CROSS DONKERHOEK BRIDGE & PASS BRIDGE PASS	
12.6	RICHMOND PROCEED AND. PROCEED JOIN HOWICK RC RENEEN PROCEED AND PA: TO WARDEN PROCEED AND THERE ARE DROP-OFFS AN ROAD THROUGH COMMISIC STREET TURN RIGHT TO PROCEED AND JOIN DB (W	JOIN ALEXANDER ROAD TURN LEFT AND JC AD JOIN N3 PROCEED AND PASS HOWICK, SS MENTROSE PROCEED JOIN N5 TURN RIG PASS VILLIERS TOLL PLAZA PROCEED AND D JOIN N3 PROCEED AND TURN LEFT JOIN NER STREET PROCEED AND TURN RIGHT J EST GATE) SELEY, MARTIN STREET. THERE STREET THERE ARE DROP-OFFS PROCEED	DIN CHIEF AL MOOI RIVER GHT TO HARI D PASS HILD M2 TURN LE OIN RISSIK E ARE DROP- TURN LEFT	J TAXI RANK TURN LEFT JOIN R56 PASS IXOPO PROCEED AND BERT LUTHULI STREET PROCEED JOIN HOWICK ROAD JOIN N3 PROCEED AND PASS TUGELA PLAZA PROCEED AND PASS VAN RISMITH TAXI RANK, THERE ARE DROP-OFFS PROCEED JOIN N3 ELBURG PROCEED AND TURN LEFT TO VOLSRORUS TAXI RANK FT TO CITYDEEP. THERE ARE DROP-OFFS PROCEED JOIN HARROW STREET PROCEED TURN RIGHT JOIN DEVILLIERS STREET, TRUMPH- JOIN RISSIK STREET PROCEED TURN RIGHT JOIN DEVILLIERS ANNESBURG PARK CITY TAXI RANK AND RETURN ON THE SAME	
12.7	FROM UMZIMKULU TAXI RAI AND JOIN ALEXANDER ROA PROCEED AND PASS HARR	D TURN LEFT JOIN CHIEF ALBERT STREET F SMITH, WARDEN PROCEED TURN LEFT JOII CHARLICILIES PROCEED AND TURN LEFT JC	NÓ PASS RIO PROCEED AN N R103 PROO	CHMOND PROCEED AND UMLAZI ROAD, THORNVILLE PROCEED DJ JOIN HOWICK ROAD JOIN N3 PASS HOWICK, MOOI RIVER CEED TURN RIGHT JOIN R34 PASS VREDE STANDERTON AND JOIN STREET PROCEED AND TURN RIGHT TO MBALENTLE TAXI RANK	
12.8	2100LL11002P10175687 - UM	ZIMKHHULU TO CARLETONVILLE.			
	WARDEN, TOLL PLAZA PRO TO BEKKESDAL TAXI RANK	CEED AND TURN LEFT JOIN R54 PROCEED A (DROP OFFS) AND RETURN TO R28 AND RE	AND TURN R TURN LEFT F	D, PIETERMARITZBURG, JOIN N3 PASS MOOI RIVER, HARRISMITH, IGHT JOIN R28 PROCEED AND CROSS N12 PROCEED TURN RIGHT PROCEED AND TURN RIGHT AND JOIN N12 PROCEED AND PASS NYX STREET TO CARLETONVILLE TAXI RANK AND BACK ON THE	
12.9	2202D4220B7500175689 - UI	MZIMKHULU TO SEKALANI.			
	PROCEED AND PASS RIETV JOIN P750 PROCEED LANGE PASS KWAMADLATHU FARM	LEI PROCEED AND PASS MAGLELA (MABER WANGHT OFFICES PROCEED AND PASS KV	) PROCEED . VAFILE LOC/ I TO UMZIMK	CLYDESDALE PROCEED AND PASS ETEMBI AND PASS IBISI AND PASS INGELI FOREST MOTEL PROCEED AND TURN RIOGHT ATION PROCEED AND PASS REEDSDALE LOCATION PROCEED AND HULU SEKALANI TAXI RANK (ON THE RIGHT) AND RETURN ON THE	

	<b>transport</b> Department: Transport		GAZETTE LGKZNG23-2019-SEP	
	Province of KwaZulu-Natal		REGION: ALL	
1) 3)	Application Number: APP0115531 Applicant: SA BLOSE ID NO. 5811075809082 Association: CLERMONT AND KWADABEKA TAXI OWNERS ASS.	2) 4)	Gazette Number: LGKZNG23-2019-SEP Applicant Address: I 4 MDLALOSE ROAD CLERMONT KW-DABEKA DURBAN KWA-ZULU NATAL 3610	
5)	Existing Licence Holder: NOT APPLICABLE ID NO. NOT APPLICABLE	6)	Existing Licence Holder Address: NOT APPLICABLE	
7)	Type of application: NEW OPERATING LICENCE	8)	Operating Licence Number: 1267937	
9)	Vehicle Type: MINIBUS TAXI	10)	1 X 9-16 (SEATED) + 0 (STANDING)	
11) 12.1	Region: DURBAN WEST 21004R2206P900048120 - CLERMONT TO WESTMEAD			
12.1	FROM CLERMONT TAXI RANK TURN INTO CLERMONT ROAD JOIN POSS TURN RIGHT INTO LAUGHT STREET, TURN LEFT INTO GLENUGIE ROAD, TRAFFORD ROAD JOIN GOODWOOD ROAD, TURN LEFT INTO MAHOGAN ROUTE TO CLERMONT TAXI RANK. FROM CLERMONT TAXI RANK TURN RIGHT INTO CLERMONT ROAD JOIN STREET, TURN RIGHT INTO LAUTH STREET, TURN LEFT INTO GLENUGIE RIGHT INTO TRAFFORD ROAD JOIN HILLCLIMB ROAD TO MONZA TO A D SAME ROUTE.	, TURN LEFT IY ROAD A 1 N POSSELT I E ROAD, TU	I INTO OLD MAIN ROAD, JOIN RICHMOND ROAD, TURN RIGHT INTO TO A DESIGNATED TAXI STOP AND RETURN ALONG THE SAME ROAD JOIN SHEPSTONE ROAD, TURN RIGHT INTO CROMPTON RN RIGHT INTO OLD MAIN ROAD JOIN RICHMOND ROAD, TURN	
	FROM CLERMONT TAXI RANK TURN RIGHT INTO CLERMONT ROAD JOIN TURN RIGHT INTO LAUTH STREET, TURN LEFT INTO GLENUGIE ROAD T ALEXANDER ROAD, TURN LEFT TO MALCOLM ROAD, TURN RIGHT INTO ROAD TO A DESIGNATED TAXI STOP AND RETURN ALONG THE SAME RI	URN RIGHT CIRCUIT RO	INTO OLD MAIN ROAD JOIN RICHMOND ROAD, TURN RIGHT INTO DAD, TURN RIGHT INTO CLARK ROAD, TURN LEFT INTO ALEXANDER	
12.2	21004R2206P900048121 - CONDITIONS GENERAL CONDITIONS APPLICABLE TO ALL ROUTES: 1).PASSENGERS MAY BE PICKED UP AND/OR SET DOWN ONLY AT DESI 2) ON THE INBOUND TRIP TO DURBAN, NO PASSENGERS MAY BE PICKE AVENUE TAXI RANK NO.231 3) ON THE TRIP TO MOLWENI WYEBANK, NO PASSENGERS MAY BE SET 4) ENTRY OR RANKING ON PRIVATE PROPERTY IS NOT PERMITTED WIT MUST BE SUPPLIED TO THE BOARD. 5) WITHOUT HAVING ENTERED INTO AN AGREEMENT WITH OTHER OPE ACT 2000, THE PICKING UP OR SETTING OF PASSENGERS ON SUCH AG 6) AT RANKS, WHETHER ON-STREET OR OFF-STREET, ONLY THE TAXIS RANK. EXCESS VEHICLES MUST HOLD ELSEWHERE. 7) RANK PERMITS OR LETTERS OF AUTHONITY MUST BE PRODUCED IN AND CITIES AND IN PARTICULAR INTER-PROVINCIAL DESTINATIONS. 8) THE ALLOCATION OF ANY ROUTE OR PORTION OF ROUTE IS SUBJEC FAITH AND THAT SUCH ROUTE WILL BE INVALID SHOULD IT TRANSPIRE DUE TO IT HAVING BEEN APPROVED BASED ON INCORRECT OR FALSE SUCH INSTANCE THE OPERATING LICENCE MUST BE FETURNED TO TH 9) THE VEHICLE MUST BE COVERED BY MOTOR VEHICLE INSURANCE A	DUPEN RC DOWN UNT HOUT THE RATORS OF REEMENT N THAT CAN RESPECT C TO THE C THAT THE INFORMATI IE BOARD F	DUTE FROM ENTERING THE N3, UNTIL REACHING UNIVERSITY TIL REACHING M13. WRITTEN PERMISSION OF THE LANDLORD, A COPY OF WHICH N A COMMON ROUTE, AS CONTEMPLATED BY SECTION 88(2) OF AUST BE SUPPLIED TO THE BOARD. BE ACCOMADATED IN THE DEMARCATED AREA MAY OCCUPY THE OF ALL RANKS IN MUNICIPAL AREAS, IN PARTICULAR MAJOR TOWNS CONDITION THAT IT HAS BEEN APPROVED AND ALLOCATED IN GOOI ROUTE OR PORTION THERE OF WILL, OR HAS CAUSED CONFLICT ON SUPPLIED TO THE BOARD OR AS RESULT OF AN ERROR.IN OR CORRECTION.	
12.3	21004R2206RK00048118 - CLERMONT TO DURBAN FROM CLERMONT TAXI RANK TURN RIGHT INTO CLERMONT ROAD, JOI ROAD, TURN RIGHT INTO M13 JOIN N3, WESTERN FREE WAY, TURN RIG ALIWAL STREET, TURN LEFT INTO PINE STREET, TURN RIGHT INTO RUS UNIVERSITY AVENUE TURN RIGHT INTO RANK NO.231 WARWICK AVENU ROAD ONTO N3 OFF RAMP AND USE SAME ROUTE TO CLERMONT TAXI	HT INTO GE SSELL STRE JE AND RET	REY STREET, TURN LEFT INTO WEST STREET, TURN LEFT INTO ET, TURN LEFT INTO LEOPOLD STREET, JOIN MARKET STREET,	
12.4	21004R2206RK00048119 - CLERMONT TO PINETOWN			
	FROM CLERMONT TAXI RANK TURN RIGHT INTO CLERMONT ROAD JOIN STREET, TURN RIGHT INTO UNION LANE, TURN LEFT INTO GLENUGIE R TAXI RANK. RETURN FROM HILL STREET TURN LEFT INTO MOODIE STREET JOIN GLENUGIE STREET, TURN LEFT INTO SHEPSTONE ROAD JOIN POSSELT ROAD JOIN RANK.	OAD JOIN M	IOODIE STREET, TURN RIGHT INTO HILL STREET INTO HILL STREET	
12.5	2206PB2206R400048117 - CLERMONT TO WESTMEAD			

		<b>transport</b> Department: Transport Province of KwaZulu-Nata	1	GAZETTE LGKZNG23-2019-SEP REGION: ALL
12.6	FROM CLERMO STREET, TURN RANK AND RET INTO CROMPTO	RIGHT INTO UNION LANE, TURN LEFT URN WITH HILL STREET TURN LEFT IN	RMONT ROAD JOIN POSSELT ROAD JOIN SHEPST INTO GLENUGIE ROAD JOIN MOODIE, TURN RIGH TO MOODIE STREET JOIN GLENUGIE ROAD TURN DNE ROAD JOIN POLSSELT ROAD CLERMONT RO/	T INTO HILL STREET INTO HILL STREET TAXI I RIGHT INTO LAUGHT STREET, TURN LEFT
12.7	FROM KWADAB JOINING OTTO TURN LEFT INTO INTO LEOPOLD	VOLEK ROAD, JOIN STAPLETON ROAD O WEST STREET, TURN LEFT INTO ALI STREET, TO CITY MARKET, UNIVERSI LEFT INTO CANNONGATE ROAD ALON	EL TURN LEFT INTO NORTH ROAD, TURN RIGHT IN , JOIN M13, JOIN N3 TURN RIGHT INTO WESTERN WAL STREET, TURN LEFT INTO PINE STREET, TUF TY AVENUE TURN RIGHT INTO RANK NO. 231 WAR G N3 OFF RAMP AND USING THE SAME ROUTE IN	FREEWAY, TURN RIGHT INTO GREY STREET RN RIGHT INTO RUSSEL STREET, TURN LEFT WICK AVENUE AND RETURN WITH WARWICK
12.8	FROM KWADAB JOINING OTTO TURN LEFT INTO INTO LEOPOLD	VOLEK ROAD, JOIN STAPLETON ROAD O WEST STREET, TURN LEFT INTO ALI STREET, TO CITY MARKET, UNIVERSI' LEFT INTO CANNONGATE ROAD ALON	EL TURN LEFT INTO NORTH ROAD, TURN RIGHT IN , JOIN M13, JOIN N3 TURN RIGHT INTO WESTERN WAL STREET, TURN LEFT INTO PINE STREET, TUF TY AVENUE TURN RIGHT INTO RANK NO. 231 WAR G N3 OFF RAMP AND USING THE SAME ROUTE IN	FREEWAY, TURN RIGHT INTO GREY STREET RN RIGHT INTO RUSSEL STREET, TURN LEFT WICK AVENUE AND RETURN WITH WARWICK
12.9	FROM KWA-DAE ROAD, JOIN OT INTO WEST STF STREET TURN F	TO VOLEK ROAD JOIN STAPLETON RO REET TURN LEFT INTO ALIWAL STREE RIGHT INTO CITY MARKET UNIVERSITY LEFT INTO CANNONGATE ROAD ALON	BEKA CLINIC TURN RIGHT INTO NORTH ROAD TUP AD, TURN LEFT TO M13 JOIN WESTERN FREE WA I TURN LEFT INTO PINE STREET, TURN RIGHT INT / AVENUE TURN RIGHT INTO RANK NO.231 WARW G N3 OFF RAMP AND USING THE SAME ROUTE IN	Y, TURN RIGHT INTO GREY STREET TURN LEFT O RUSSEL STREET TURN LEFT INTO LEOPOLD ICK AVENUE AND RETURN WITH WARWICK
12.10	FROM KK TAXI I ROAD TURN RIG LEFT INTO ALIW UNIVERSITY AV	GHT INTO M13 JOIN N3 TURN RIGHT IN /AY STREET TURN LEFT INTO PINE ST 'ENUE TURN RIGHT INTO RANK NO.231	D DURBAN TURN RIGHT INTO 12TH STREET JOIN DINKELMAN TO WESTERN FREEWAY, TURN RIGHT INTO GREY REET, TURN RIGHT INTO RUSSEL STREET, TURN I WARWICK AVENUE AND RETURN AND RETURN G THE SAME ROUTE PROCEEDING TO KK HOSTEI	Y STREET TURN LEFT INTO WEST STREET TURN LEFT INTO LEOPOLD STREET, TO CITY MARKET WITH WARWICK AVENUE TURNING LEFT INTO
12.11	FROM KWADAB ROAD, JOIN OT LEFT INTO WES LEOPOLD STRE WARWICK AVEN	TO VOLEK ROAD, JOIN STAPLETON RO ST STREET, TURN LEFT INTO ALIWAL S SET, TURN RIGHT INTO CITY MARKET, <sup>1</sup>	EKA CLINIC TURN RIGHT INTO NORTH ROAD, TURI DAD, TURN LEFT TO M13, JOIN N3, WESTERN FREE TREET, TURN LEFT INTO PINE STREET, TURN RIG UNIVERSITY AVENUE, TURN RIGHT INTO RANK NC ROAD ALONG N3 OFF RAMP AND USING THE SAME	E WAY, TURN RIGHT INTO GREY STREET, TURN HT INTO RUSSEL STREET, TURN LEFT INTO D. 231 WARWICK AVENUE AND RETURN WITH
12.12	FROM KK TAXI I STAPLETON RC STREET, TURN TO CITY MARKE INTO CANNONG	DAD, TURN RIGHT INTO M13 JOIN N3, T LEFT INTO AILWAL STREET, TURN LEF ET, UNIVERSITY AVENUE, TURN RIGHT GATE ROAD ALONG N3 OFF RAMP AND	TURN RIGHT INTO 12TH STREET JOIN DINKELMAN URN RIGHT INTO WESTERN FREEWAY, TURN RIG FT INTO PINE STREET, TURN RIGHT INTO RUSSEL INTO RANK NO. 231/ WARWICK AVENUE AND RET USING THE SAME ROUTE PROCEEDING TO KK HO	HT INTO GREY STREET, TURN LEFT INTO WEST STREET, TURN LEFT INTO LEOPOLD STREET, 'URN WITH WARWICK AVENUE TURNING LEFT
12.13	FROM KK TAXI I TURN LEFT INTI RICHMOND ROV AND RETURN A TURN RIGHT IN INTO LAUGHT S JOIN HILLCLIME WESTMEAD / B SHEPSTONE RC OLD MAIN ROAI RIGHT INTO CL/ RANK.	D CROMPTON STREET TURN RIGHT IN AD TURN RIGHT INTO TRAFFORD STRI LONG THE SAME ROUTE TO KK TAXI F TO 12TH STREET JOIN DINKELMAN RC ITREET TURN LEFT INTO GLENUGER R ROAD TO MONZA ROAD TO A DESIGN AKERYFROM KK TAXI RANK TURN LEF DAD TURN RIGHT INTO CROMPTON ST D RICHMOND ROAD TURN RIGHT INTO ARK ROAD TURN LEFT INTO ALEXAND	TURN RIGHT INTO 12TH STREET, JOIN DINKELMAI ITO LAUTH STREET TURN LEFT INTO GLENUGIE R EET JOIN GOODWOOD ROAD TURN LEFT INTO MA KANK. (11) KK TO WESTMEAD / METROFILE FROM JAD TURN RIGHT INTO SHEPSTONE ROAD TURN F OAD TURN RIGHT INTO SUD MAIN ROAD RICHMON LATED TAXI STOP AND RETURN ALONG THE SAME I INTO NORTH ROAD, TURN RIGHT INTO SRD AVE REET TURN RIGHT INTO LAUGHT ROAD, TURN LE ALEXANDE ROAD, TURN LEFT INTO MALCOM RO/ ER ROAD TO A DESIGNATED TAXI STOP AND RETURN INTO MOATH AND AL SIGNATED TAXI STOP AND RETURN STOP AND ROAD, TURN LEFT INTO MALCOM RO/ ER ROAD TO A DESIGNATED TAXI STOP AND RETURN	IOAD TURN RIGHT INTO OLD MAIN ROAD, HOGANY ROAD TO A DESIGNATED TAXI STOP KK TAXI RANK TURN LEFT INTO NORTH ROAD IIGHT INTO CROMPTON STREET TURN RIGHT ID ROAD TURN RIGHT INTO TRAFFORD STREET FROUTE TO KK TAXI RANK. (111) KK TO NUE JOIN DINKELMAN ROAD TURN RIGHT INTO FT INTO GLENUGIE ROAD, TURN RIGHT INTO AT TURN RIGHT INTO CIRCUIT ROAD TURN
12.14	FROM KWA-DAE ROAD, TURN RI JOIN MOODIE S GLENUGIE ROA	GHT INTO SHEPSTONE ROAD, TURN F TREET, TURN RIGHT INTO HILL STREE D, TURN RIGHT INTO LAUTH STREET,	I BEKA CLINIC TURN RIGHT INTO NORTH ROAD, TUR RIGHT CROMPTON STREET, TURN RIGHT INTO UNI ET, INTO HILL TAXI RANK AND RETURN WITH HILL : TURN LEFT INTO CROMPTON STREET, TURN LEF TINTO NORTH ROAD AND PROCEED TO KWA-DA	ION LANE, TURN LEFT INTO GLENUGIE ROAD STREET, TURN LEFT INTO MOODIE STREET JOIN T INTO SHEPTONE ROAD, TURN RIGHT INTO
12.15	FROM KK RANK RIGHT INTO CR STREET INTO H LAUTH STREET	OMPTON STREET TURN RIGHT INTO U	RIGHT INTO 12TH STREET JOIN DINKELMAN ROA INION LANE TURN LEFT INTO GLENUGIE ROAD JO WITH HILL STREET TURN LEFT INTO MOODIE STR TURN LEFT INTO SHEPSTONE ROAD TURN RIGH	IN MOODIE STREET TURN LEFT INTO HILL EET JOIN GLENUGIE ROAD TURN RIGHT INTO

		<b>transport</b> Department: Transport Province of KwaZulu-Natal	GAZETTE LGKZNG23-2019-SEP REGION: ALL
12.16	FROM KWADAB TURN RIGHT IN JOINING MOOD STREET JOIN G	TO SHEPSTONE ROAD, TURN RIGHT INTO C IE STREET, TURN LEFT INTO HILL STREET, I LENUGIE ROAD TURN RIGHT INTO LAUTH S	IN LEFT INTO NORTH ROAD, TURN LEFT INTO 3RD AVENUE JOINING DINKELMAN ROAD, ROMPTON STREET, TURN RIGHT INTO UNION LANE, TURN LEFT INTO GLENUGIE ROAD ITO HILL STREET TAXI RANK AND RETURN WITH HILL STREET, TURN LEFT INTO MOODIE "REET, TURN LEFT INTO CROMPTON STREET, TURN LEFT INTO SHEPSTONE ROAD TURN AD, AND PROCEED TO KWA-DABEKA A TAXI RANK.
12.17	FROM KWA DAE ROAD, TURN RI ROAD JOIN MOO STREET JOIN G	GHT INTO SHEPSTONE ROAD, TURN RIGHT DDIE STREET, TURN RIGHT INTO HILL STREI LENUGIE ROAD, TURN RIGHT INTO LAUTH S	CLINIC TURN RIGHT INTO NORTH ROAD, TURN RIGHT INTO 3RD AVENUE JOIN DINKELMAN NTO CROMPTON STREET, TURN RIGHT INTO UNION LANE, TURN LEFT INTO GLENUGIE ET, INTO HILL TAXI RANK AND RETURN WITH HILL STREET, TURN LEFT INTO MOODIE TREET, TURN LEFT INTO CROMPTON STREET, TURN LEFT INTO SHEPSTONE ROAD, TURN JE, LEFT INTO NORTH ROAD AND PROCEED TO KWA DABEKA "D" TAXI RANK.
12.18	FROM KK RANK TURN RIGHT IN HILL STREET IN INTO LAUTH ST	TO CROMPTON STREET, TURN RIGHT INTO TO HILL STREET TAXI RANK AND RETURN W	T INTO 12TH STREET, JOIN DINKELMAN ROAD, TURN RIGHT INTO SHEPSTONE ROAD, JNION LANE, TURN LEFT INTO GLENUGIE ROAD, JOIN MOODIE STREET, TURN LEFT INTO ITH HILL STREET, TURN LEFT INTO MOODIE STREET, JOIN GLENUGIE ROAD, TURN RIGHT , TURN LEFT INTO SHEPSTONE ROAD, TURN RIGHT INTO DINKELMAN ROAD, TURN RIGHT GHT INTO AND INTO KK TAXI RANK.
12.19	FROM KK TAXI F TURN LEFT INT RICHMOND ROJ AND RETURN A FROM KK TAXI F ROAD, TURN RI ROAD, TURN RI ROAD, TURN RI	O CROMPTON STREET, TURN RIGHT INTO L AD, TURN RIGHT INTO TRAFFORD STREET, J LONG THE SAME ROUTE TO KK TAXI RANK. RANK TURN LEFT INTO NORTH ROAD, TURN GHT INTO SHEPSTONE ROAD, TURN RIGHT	RIGHT INTO 12TH STREET, JOIN DINKELMAN ROAD, TURN RIGHT INTO SHEPSTONE ROAD, NUTH STREET, TURN LEFT INTO GLENUGIE ROAD, TURN RIGHT INTO OLD MAIN ROAD, OIN GOODWOOD ROAD, TURN LEFT INTO MAHOGANY ROAD TO A DESIGNATED TAXI STOP RIGHT INTO 12TH STREET JOIN DINKELMAN NTO CROMPTON STREET, TURN RIGHT INTO LAUGHT STREET, TURN LEFT INTO GLENUGIE D, TURN RIGHT INTO TRAFFORD STREET JOIN HILLCLIMB ROAD, TO MONZA ROAD TO A OUTRE TO KK TAXI BANK
	FROM KK TAXI F ROAD, TURN RI ROAD, TURN RI INTO CIRCUIT R	RANK TURN LEFT INTO NORTH ROAD, TURN GHT INTO SHEPSTONE ROAD, TURN RIGHT GHT INTO OLD MAIN ROAD, RICHMOND ROA	

		transport		GAZETTE
$\mathcal{Q}$		Department:		LGKZNG23-2019-SEP
4		Transport Province of KwaZulu-Natal		REGION: ALL
1)	Application Num	ber: APP0115534	2)	Gazette Number: LGKZNG23-2019-SEP
3)	Applicant: M NTS ID NO. 561102544 Association: BHE		4)	Applicant Address: P O BOX 929 NKANDLA 3855
5)	Existing Licence ID NO. NOT APPL	Holder: NOT APPLICABLE LICABLE	6)	Existing Licence Holder Address: NOT APPLICABLE
7)	Type of applicati	on: NEW OPERATING LICENCE	8)	Operating Licence Number: LGKZN0703000204
9)	Vehicle Type: MI	NIBUS	10)	1 X 15 (SEATED) + 0 (STANDING)
11)	Region: UTHUNG	GULU		
12.1	FROM DOLWANE NQUTU, PICK UP DOWN PASSENG SET DOWN PASS STRAIGHT TILL P	AND SET DOWN PASSENGERS, TAKE THE RIGHT HAN ERS, GO AND PASS VULEKA, GO AHEAD AGAIN TILL S ENGERS, GO PASS KTAZA, STRAIGHT ON TILL STOP ASS GARAGE, TURN LEFT ON VICTORIA STREET, TUF	ND TO JOIN PS STOP SIGN, TU SIGN, TURN R	ASSENGERS, GO AHEAD TILL Y-JUNCTION, WRITTEN QUDENI AND 10, GO DOWN AND CROSS NSUZE BRIDGE, PICK UP AND SET 19NI LEFT TO JOIN R68, GO ON AND CROSS MHLATHUZE BRIDGE, 1GHT TO JOIN R34, FROM ULUNDI, SET DOWN PASSENGERS, GO N INTO MELMOTH TAXI RANK.
12.2	12.2 2207EP1205GJ10121271 - NKANDLA TO JOHANNESBURG CBD FROM DOLWANE (NKANDLA) TAXI RANK TAKE P16/2 & P16/3 ROAD, TO R55, TURN LEFT TO R48, THEN LEFT TO R68 IN NQUTHU TO BLOOD RIVER STREET, INTO R34, UTRECHT CONTINUE TO STOP STREET, TURN RIGHT INTO R23 VOLKSRUST ROAD, INTO LAINGNEK STREET, TURN LEFT INTO JOUBERT STREET, RIGHT AGAIN INTO PIENAAR STREET IN VOLKSRUST, CONTINUE ALONG R23, INTO BOTHA STREET, RIGHT ON LOMBARD STREET, LEFT TO R23, PASS ON KROGH STREET, IN STANDERTON, CONTINUE ON R23, PASS GREYLINGSTAD, BALFOUR, TURNING RIGHT INTO N3, CONTINUE LEFT INTO M2 WEST, SET DOWN PASSENGERS, RIGHT INTO MAIN REEF ROAD, TURNING LEFT ON THE SAME STREET, JOIN JOHN PAGE ROAD, INTO JEPPE STATION, TURN LEFT INTO COMMISSIONER STREET SET DOWN PASSENGERS, CONTINUE TURN RIGHT INTO VON WIELLIGH, SET DOWN PASSENGERS, CONTINUE TURN LEFT INTO PLEIN STREET, SET DOWN PASSENGERS, CONTINUE TURN RIGHT INTO RISSIK STREET, SET DOWN PASSENGERS, CONTINUE TURN RIGHT INTO DE VILIERS STREET, SET DOWN PASSENGERS, CONTINUE INTO PARK CITY IN THE MUNICIPALITY OF JOHANNESBURG			
	INTO JOHN PAGE	INTO MAIN REEF TURN INTO M2, CONTINUE LEFT IN		INUE TURN LEFT INTO MARKET STREET, CONTINUE TURN RIGHT CONTINUE SAME ROUTE AS ON THE FORWARD JOURNEY.
12.3	FROM (NKANDLA TAKE THE LEFT F QUDENI TAXI RAI R68, SET DOWN I	AND TO JOIN P16/3, PICK UP AND SET DOWN PASSE NK, PASS MACHUWNINI CLINIC, UP TO SLUTSHANA PI	NGERS, DRIV	DWN GO ON THE Y-JUNCTION, WRITTEN QUDENI AND NQUTU, E ON TO PASS EKOMBE POLICE STATION AND HOSPITAL, PASS ET DOWN PASSENGERS, ON THE STOP SIGN TURN LEFT TO JOIN TURN RIGHT TO SET DOWN PASSENGERS, TURN LEFT TO NQUTU
12.4	2207EP2206YH10	121270 - 8.DOLWANE TO ULUNDI.		
	QUDENI AND NQI TILL NSUZE BRID TO JOIN R68, GO	UTU, PICK UP AND SET DOWN PASSENGERS, TAKE TI GE, GO ON AND PASS VULEKA TILL STOP SIGN, SET I ON AND CROSS MHLATHUZE BRIDGE, SET DOWN PA DGE TILL STOP SIGN, TURN LEFT TO JOIN R66, GO I	HE RIGHT HAN DOWN PASSE ISS KATAZA, J	ET DOWN PASSENGERS, GO ON TILL Y-JUNCTION WRITTEN ID TO JOIN P90, PICK UP AND SET DOWN PASSENGERS, GO DOWN NGERS ONLY, TURN LEFT TO JOIN P50/3, DRIVE 1KM, TURN RIGHT UST AFTER KATAZA, TURN LEFT, GO STRAIGHT PASS IGHT TILL UNDER RAILWAY BRIDGE, TURN RIGHT TO ULUNDI TAXI
12.5	FROM (NKANDLA STOP SIGN , TUR GREYTOWN, TUF	N RIGHT SET DOWN TO JOIN R74, GO (RESTRICTED F	ROM PICKING	DOWN, TO JOHNSON'S DRIFT UP TO KRANSKOP, PICK UP ON THE & UP AND SETTING DOWN) PASS KRANSKOP, BEFORE IGN TURN LEFT TO JOIN R33 AND GREYTOWN ROAD, BHAMBATHA MASUKWANE TAXI RANK AND NOT RETURN TRIP.
12.6	FROM (NKANDLA TO JOIN R74, PAS		AND KEEP LE	NSON'S DRIFT UP TO KRANSKOP, ON THE STOP SIGN TURN RIGHT FT TO JOIN N2 TO DURBAN, TURN LEFT TO JOIN VICTORY STREET, URN
12.7	FROM (NKANDLA DOWN PASSENG		GCOTHOYI, F	SET DOWN PASSENGERS TO JOHNSONS DRIFT, PICK UP AND SET PICK UP AND SET DOWN PASSENGERS, TILL TO KRANSKOP, AT
12.8	FROM (NKANDLA QUDENI AND NQI DOWN, CROSS IT	JTU, TAKE THE RIGHT HAND, JOIN P90, PICK UP AND	SET DOWN PA	WN PASSENGERS P16/2, GO AHEAD TILL Y-JUNCTION, WRITTEN ASSENGERS, GO ON TILL NSUZE BRIDGE, NO PICK UP AND SET N, TURN RIGHT TO JOIN P50/3, GO STRAIGHT TO TOWN PASS
12.9	FROM (NKANDLA TURN LEFT TO JO TO LINDELA, AT T	DIN P15, PICK UP AND SET DOWN PASSENGERS, GO	AHEAD TILL N HT ON P15, G	CK UP PASSENGERS, JUST BEFORE JOHNSONS DRIFT BRIDGE, SUZE BRIDGE, PICK AND SET DOWN PASSENGERS, CROSS IT UP O AHEAD TILL STOP SIGN P50/2, TURN RIGHT, GO STRAIGHT AND RN.

		transport		GAZETTE
		Transport Province of KwaZulu-Natal		REGION: ALL
1)		Application Number: APP0115540	2)	Gazette Number: LGKZNG23-2019-SEP
3)		Applicant: NOLWAZI ZODWA DHLALISA ID NO. 9210020306086 Association: KLIPRIVER TAXI ASSOCIATION	2) 4)	Applicant Address: PO BOX 1541 EZAKHENI 3381
5)		Existing Licence Holder: MS DHLALISA ID NO. 4908315186080	6)	Existing Licence Holder Address: 17/18 FLAMINGO BUILDING MAMELODI EAST MAMELODI GAUTENG 0122
7)		Type of application: DECEASED TRANSFER AND NEW OPERATING LICENCE	8)	Operating Licence Number: LKNKZN0121121
9) 1		Vehicle Type: MINIBUS Region: UTHUKELA	10)	1 X 15 (SEATED) + 0 (STANDING)
	2.1	2202DH2202DH00051141 - CONDITIONS/RESTRICTIONS		
	2. 1			
		PASSENGERS MAY BE PICKED UP AND/OR SET DOWN ONLY AT DESIGNATE	ED TAXI	RANK OR TAXI STOP, WHICH SHALL EXCLUDE BUS STOPS.
		ON THE INBOUND TRIP TO DURBAN, NEWCASTLE, DUNDEE, COLENSO, GRE THE MAGISTERIAL OF KLIPRIVER UNTIL REACHING THE DESTINATION RANK		N NO PASSENGERS MAY BE PICKED UP ENROUTE FROM LEAVING
		ON THE RETURN TRIP TO KKLIPRIVER, NO PASSENGERS MAY BE SET DOW	'N UNTI	L REACHING THE MAGISTERIAL DISTRICT OF KLIPRIVER.
		ENTRY OR RANKING ON PRIVATE PROPERTY IS NOT PERMITTED WITHOUT TO THE BOARD BEFORE ISSUE OPERATING LICENCE.	PERMI	SSION OF THE LANDLORD, A COPY OF WHICH MUST BE SUPPLIED
		WITHOUT HAVING ENTERED INTO AN AGREEMENT WITH OTHER OPERATOR ACT 22 OF 2000, THE PICKING UP OR SETTING DOWN OF PASSENGERS ON SUPPLIED TO THE BOARD.		
		AT RANKS, WHETHER ON -STREET OR OFF-STREET, ONLY THE TAXIS THAT RANK, EXCESS VEHICLES MUST HOLD ELSEWHERE AT DESIGNATED HOLD		
		RANK PERMITS OR LETTERS OF AUTHORITY MUST BE PRODUCED IN RESP TOWNS AND CITIES.	ECT OF	ALL RANKS IN MUNICIPAL ARREARS, IN PARTICULAR MAJOR
		THE ALLOCATION OF ANY ROUTE OR PORTION OF A ROUTE IS SUBJECT TO FAITH AND THAT SUCH ROUTE WILL BE INVALID SHOULD IT TRANSPIRE TH/ DUE TO IT HAVING BEEN APPROVED BASED ON INCORRECT OR FALSE INFO SUCH INSTANCE THE OPERATING LICENCE MUST BE RETURNED TO THE BO	AT THE ORMAT	ROUTE OR PORTION THEREOF WILL, OR HAS CAUSED CONFLICT ION SUPPLIED TO THE BOARD OR AS A RESULT OF AN ERROR. IN
		THE VEHICLE MUST BE COVERED BY MOTOR VEHICLE INSURANCE AS WEL	L AS PE	ERSONAL LIABILITY INSURANCE.
12	2.2	2202DH2202DH00053442 - EZAKHENI TO LADYSMITH/LYELL STREET TAXI RA A INBOUND: FROM EZAKHENI TAXI RANK AT SHAKA STREET,ALONG SHAKA INTO HELPMEKAAR ROAD LOAD AND OFFLOAD INTO DANSKRAAL LOAD ANN ROAD,TURN LEFT INTO THOMPSON ROAD INTO ILLING ROAD LOAD AND OF LEFT INTO CRAWSHAW ROAD INTO LYEEL STREET,TURNRIGHT INTO LYELL INTO MURCHISON STREET OFFLOAD ALONG MURCHISON TURN LEFT INTO LYELL STREET TAXI RANK.	STREE D OFFL FLOAD STREE	T TURN INTO P325 LOAD AND OFFLOAD,ALONG P325 TURN LEFT OAD,ALONG HELPMEKAAR ROAD TURN LEFT INTO NEWCASTLE ALONG ILLING ROAD TURN RIGHT INTO ALFRED STREET TURN IT TAXI RANK.OR PROCEED ALONG ALFRED STREET,TURN LEFT
		B. OUTBOUND: FROM LYELL STREET TAXI RANK TURN LEFT INTO QUEEN S CRASHSHAW ROAD ALONG CRAWSHAW ROAD INTO NEWCASTLE ROAD AL HELPMEKAAR ROAD TURN RIGHT INTO P323 ROAD ALONG P325 ROAD TUR	ONG NE	EWCASTLE ROAD TURN RIGHT INTO HELPMEKAAR ROAD ALONG
		ROUTE TWO A. INBOUND : FROM EZAKHENI D SECTION BUS TERMINUS STIMELA ROAD A INDUSTRIAL AREA(PIETERS).	ALONG	STIMELA ROAD TURN LEFT INTO P333 TURN LEFT INTO EZAKHENI
		B. OUTBOUND: USE THE SAME ROUTE AS PER FORWARD ROUTE.		

		<b>transport</b> Department: Transport Province of KwaZulu-Natal		GAZETTE LGKZNG23-2019-SEP REGION: ALL
1) 3)	Applicant: LP M ID NO. 83042654		2) 4)	Gazette Number: LGKZNG23-2019-SEP Applicant Address: 39 ST MARYS ROAD KLOOP PINETOWN KWA-ZULU NATAL 3610
5)	Existing Licenc ID NO. NOT APP	e Holder: NOT APPLICABLE PLICABLE	6)	Existing Licence Holder Address: NOT APPLICABLE
7)	Type of applicat	tion: NEW OPERATING LICENCE	8)	Operating Licence Number: NOTAVAILABLE
7) 9)	Vehicle Type: M		0) 10)	1 X 15 (SEATED) + 0 (STANDING)
11)	Region: DURBA		,	
12.1	PICK UP AND DI KWAMASHU TA PROCEED INTO OFF, THEN TUR FLORIDA ROAD NORTH PICK UF	ROP OFF ALONG SMITH STREET, THEN TURN RIGH XI RANK, TEACHERS CENTRE, DURBAN RAILWAY S ALBERT STREET PROCEED INTO (R102) UMNGENI N LEFT INTO KENT ROAD, PICK UP DROP AT GAME PICK UP AND DROP OFF EN-ROUTE, THEN TURN I	T INTO FIELD STR TATION, GAME CI ROAD, PICK UP A CITY PROCEED II LEFT INTO MUSGR RE AND ALONG B	TURN LEFT INTO GARDNER STREET, TURN INTO SMITH STREET, IEET, PICK UP ALL COMMUTERS INTENDED TO BE CONVEYED TO TY AND ALL THE WAY TO MORNINGSIDE AND BEREA AREAS. THEN ND DROP OFF AT DURBAN RAILWAY STATION, PICK UP AND DROP NTO FIRST AVENUE, THEN MITCHELL CIRCLE, PROCEED INTO IAVE CENTRE, PROCEED AND TURN LEFT INTO (M13) BEREA ROAD EREA ROAD. PROCEED INTO WEST STREET ONLY DROPPING OFF,
12.2	FROM THEATRE UMGENI ROAD, PICKING UP OF RUSSELL STRE	NO PICKING UP OF PASSENGERS, INTO NORTH CO PASSENGERS AND RETURN ALONG NORTH COAS	DAST ROAD, RIGH T ROAD, UMGENI RWICK AVENUE, R	IGHT INTO ALICE STREET, LEFT INTO ALBERT STREET INTO T INTO OLD NORTH COAST ROAD TO RED HILL POST OFFICE, NO ROAD, SOLDIERS WAY, RIGHT INTO QUEEN STREET, RIGHT INTO IGHT INTO ALICE STREET, RIGHT INTO MARKET ROAD, LEFT INTO EED TO RANK 82.
12.3	2206NE2206RK0	0047577 - HILLCREST TO PINETOWN.		
		ST TAXI RANK LEFT INANDA ROAD, LEFT OLD MAIN RSON ROAD AND INTO ANDERSON ROAD TAXI RA		T TO M13 AND TURN LEFT TO OLD MAIN ROAD AND THEN TURN
12.4		0047579 - MOLWENI TO DURBAN AND RETURN	INK AND HE FORM	TO HIELONE ST TAXI HANK.
	FROM MOLWEN	II TAXI RANK TURN RIGHT TO INANDA ROAD, LEFT	OAD NORTH, INTO	THEN TURN LEFT INTO M13 AND LEFT INTO N3 AT PARADISE O OLD DUTCH ROAD, TURN RIGHT INTO MARKET ROAD, RIGHT INTC ED INTO THE ALLOCATED TAXI RANK.
	RETURN.			
				EFT INTO WEST STREET, LEFT INTO RUSSEL STREET AND TAXI RANK ALONG THE SAME ROUTE IN THE OPPOSITE
12.5	2206O52206NE0	0047574 - CHARTER SERVICE		
	FROM MOLWEN	II TAXI RANK TO POINT WITHIN THE PROVINCE OF I	KZN ONLY,NO PIC	KING UP OR SETTING OF PASSENGERS AT EN ROUTE.
12.6	FROM MOLWEN	10047572 - MOLWENI TO HILLCREST. II TAXI RANK TURN RIGHT TO INANDA ROAD AND TI N BACK AT ASHLEY DRIVE TO HILLCREST TAXI RAN		NN ROAD (R103) PROCEED TO A TAXI STOP NEAR BUS TOYOTA O MOLWENI BY THE SAME ROUTE.
12.7	2206O52206OY0	00047578 - MOLWENI TO KLOOF		
	KRANSKLOOF N			K ROAD AND TURN RIGHT INTO BRIDLE ROAD AND PROCEED PAST ROAD TURN RIGHT INTO OLD MAIN ROAD INTO VILLAGE
12.8	2206O52206PE0	0047575 - MOLWENI TO WATERFALL.		
				K RD AND THEN TURN RIGHT TO ROCK ROAD AND THEN TURN K TO MOLWENI TAXI RANK ALONG THE SAME ROUTE.
12.9	2206OZ21004R0	0049197 - WYEBANK TO DURBAN AND RETURN.		
	AVENUE, TURN TOWARDS DUR AVENUE, RIGHT RETURN ALONG FREEWAY (N3)	RIGHT INTO SHEPSTONE ROAD, TURN LEFT INTO O BAN, LEFT INTO BEREA ROAD NORTH, PROCEED TO INTO LANCERS LANE, RIGHT INTO WILLS ROAD AN & WARWICK AVENUE/MARKET ROAD, LEFT INTO WE IND RETURN TO MOLWENI TAXI RANKALONG THE S	LD MAIN ROAD, TU ) JOIN OLD DUTC D RANK AT WILLS SST STREET, LEFT SAME ROUTE IN T	INTO RUSSEL STREET AND PROCEED DIRECTLY INTO WESTERN
12.10	2206OZ2206PA0	0047581 - WYEBANK TO NEW GERMANY - PINETO	WN AND RETURN	
	INTO WYEBANK INTO SHEPSTOJ ROAD, RIGHT IN OLD MAIN ROAL INTO DEVON RO TURN AROUND ROAD TO REJO ROAD, THEN PF	ROAD, AND TURN LEFT INTO GLAMIS ROAD, THEN NE ROAD, RIGHT INTO BLASE ROAD AND TURN RIG ITO LENNER ROAD, LEFT INTO FALCON ROAD, RIG D, RIGHT INTO ESCOM ROAD, LEFT INTO SUFFERT DAD RIGHT INTO OPPENHEIMER STREET, RIGHT IN ON HENWOOD ROAD TO REJOIN CHERRY ROAD, L IN CROMPTON STREET ALONG CROMPTON STREE	I CROSS INTO SAI ATT INTO CHELSE HT INTO OTTO VC STREET, RIGHT IN TO BEVISS ROAD EFT INTO CHERR T, RIGHT INTO SC	RESCENT THEN TURN RIGHT INTO HILLTOP ROAD, TURN RIGHT NDER ROAD AND TURN LEFT INTO CONVENTRY AVENUE AND LEFT A AVENUE AND LEFT INTO ESCOM ROAD, LEFT VIEK ROAD, THEN PROCEED ON STAPLETON ROAD, RIGHT INTO NTO MASON STREET, RIGHT INTO OPPENHEIMER STREET, LEFT LEFT INTO CHERRY ROAD, LEFT INTO HALIFAX OTT ROAD, LEFT INTO CROMPTON STREET, RIGHT INTO HALIFAX OTT ROAD, LEFT INTO MANORS ROAD, LEFT INTO GLENUGIE INDERSON ROAD AND RANK AT ANDERSON ROAD TAXI RANK AND

		transport	GAZETTE
Sh		Department:	LGKZNG23-2019-SEP
		Transport Province of KwaZulu-Natal	REGION: ALL
	AURIS 2000		
12.11	2206OZ2206R400	0049196 - 9 WYEBANK AND WESTMEAD AND RET	JRN
	INTO WYEBANK HILLCLIMB ROAL TURN LEFT INTO RIGHT INTO ALB	ROAD, PROCEED TO PIONEER ROAD, TURN LEF ) INTO GOODWOOD ROAD, PROCEED TO P.M.C. ) SUKUZA ROAD, TURN RIGHT INTO KYLAMI ROA ERT ROAD, TURN LEFT INTO WESTMEAD ROAD /	ROCEED TO UMGABABA ROAD AND TURN BACK BY THE SAME ROAD AND TURN RIGHT I INTO M13 AND RIGHT INTO RICHMOND ROAD, TURN RIGHT TO TRAFFORD ROAD, GROUP AND RETURN BY THE SAME ROUTE AND TURN RIGHT INTO HILLCLINB ROAD, D, TURN LEFT INTO CIRCUIT ROAD AND TURN LEFT INTO MALCOLM ROAD, TURN NUD TURN LEFT INTO RICHMOND ROAD, CROSS INTO OLD MAIN ROAD AND TURN K AND RETURN TO WYEBANK ALONG THE SAME ROUTE.
12.12	2206OZ2206RK0	0047582 - WYEBANK TO PINETOWN AND RETURN	
	AND TURN RIGH RIGHT INTO WYI ROAD RIGHT ME PIRRIE CRESCE STREET,TURN R	T INTO ALMOND AVENUE AND RIGHT INTO ALÓE EBANK ROAD AND TURN RIGHT INTO THUTHUKA JONI CRESCENT, LEFT UMUNGA ROAD, RIGHT W NT AND RIGHT INTO GLAMIS ROAD THEN TURN F	ROCEED AND TURN RIGHT TO ORCHID AVENUE AND TURN LEFT INTO DAISY LANE AVENUE AND LEFT INTO CHERRY ROAD,AND TURN RIGHT INTO CIRCLE DRIVE AND DRIVE AND LEFT INTO WYEBANK ROAD,RIGHT INTO UMUNGA ROAD,LEFT UMUNGA YBANK ROAD THEN TURN LEFT INTO GLAMIS ROAD AND TURN RIGHT INTO GORDON IIGHT INTO BOSSE STREET AND RIGHT INTO BOHMER ROAD CROSS INTO HIGH LENUGIE ROAD AND TURN RIGHT INTO KINGS ROAD AND LEFT INTO ANDERSON YAME ROUTE TO WYBANK TAXI RANK.
	AND LEFT INTO BOSSE STREET, INTO BEARE DR AND LEFT INTO	WYBANK ROAD AND RIGHT INTO THUTHUKA DRI RIGHT INTO BOHMER ROAD THEN CROSS INTO I IVE,CROSS TO JOIN FAIRVIEW CRESCENT AND F	THEN TURN RIGHT INTO UMDONI CRESCENT AND TURN LEFT INTO UMUNGA ROAD VE AND LEFT INTO WYBANK ROAD, THEN LEFT INTO GLAMIS ROAD, TURN RIGHT INTO HIGH SREET AND RIGHT INTO MANORS ROAD AND RIGHT INTO DOONE ROAD, LEFT IGHT INTO FERNLEIGH ROAD LEFT INTO TYRONE SPY, RIGHT INTO PADFIELD ROAD AD AND TURN RIGHT INTO KINGS ROAD AND LEFT INTO ANDERSON ROAD INTO E TO WYBANK TAXI RANK.
	WYBANK ROAD, PROCEED INTO ROAD,LEFT INTO RIGHT INTO CHU INTO VILLAGE R	RIGHT INTO MARIEVALE DRIVE AND TURN RIGHT KLOOFLANDS ROAD AND LEFT INTO BUCKINGHA D DOUGLAS ROAD AND TURN LEFT INTO KLOOF JRCH ROAD,PROCEED TO WILLINGDON AVENUE	RIGHT INTO ZAMOKUHLE ROAD AND TURN RIGHT INTO ROCK AND TURN RIGHT INTO INTO KRANTZVIEW ROAD AND TURN LEFT INTO EDWIN SWALES ROAD AND M ROAD AND LEFT INTO EMOLWENI ROAD AND RIGHT INTO DAN PIENAAR "ALLS ROAD AND RIGHT INTO IMPANGELE ROAD, TURN LEFT INTO ABELIA ROAD AND TURN RIGHT INTO PIONEER ROAD, PROCEED INTO OLD MAIN ROAD, AND TURN LEFT IAIN ROAD AND RIGHT INTO ANDERSON ROAD INTO ANDERSON TAXI RANK AND
12.13	2206RK2206R400	0047571 - 3. MOLWENI TO WESTMEAD.	
			EFT OLD MAIN ROAD AND TURN LEFT TO M13 TURN RIGHT TO RICHMOND ROAD EXANDER ROAD AND RETURN BY THE SAME ROUTE.
12.14	2206RK2206RK0	0047568 - 1. MOLWENI TO PINETOWN.	
			PROCEED PASS WATERFALL TO HILLCREST THEN TURN LEFT TO OLD MAIN ROAD AN ND TURN RIGHT TO ANDERSON RD. INTO ANDERSON RD. TAXI RANK AND RETURN
12.15	2206RK2206RK0	0047569 - 2. MOLWENI TO NEW GERMANY.	
	MAIN ROAD IN P		CEED TURN LEFT OLD MAIN RD. AND TURN LEFT TO M13 AND TURN LEFT TO OLD D THEN TURN RIGHT TO LAUTH ROAD AND TURN LEFT TO CROMPTON STREET AND ROUND AND RETURN BY THE SAME ROUTE.

2		<b>transport</b> Department: Transport Province of KwaZulu-Natal		GAZETTE LGKZNG23-2019-SEP REGION: ALL
1)	Application Nur	nber: APP0115563	2)	Gazette Number: LGKZNG23-2019-SEP
3)	ID NO. 82110258	JSI DALTON HADEBE 329081 ILUMAYO TAXI ASSOCIATION	4)	Applicant Address: PO BOX 4245 LADYSMITH
				3370
5)	Existing Licence ID NO. 47091156	e Holder: NB HADEBE 502080	6)	Existing Licence Holder Address: PO. BOX 4245 LADYSMITH
				3370
7)	Type of applicat	ion: NORMAL TRANSFER	8)	Operating Licence Number: LGKZN0303000953
9)	Vehicle Type: M	INIBUS	10)	1 X 15 (SEATED) + 0 (STANDING)
11)	Region: UTHUK	ELA		
12.1	FROM MHLUMA HLONYANA, STF SCHOOL, LADYS NHLALAKAHLE 1 ROAD, TURN LE STREET, INTO G CONVENT STRE	AIGHT TO WEENEN TAXI RANK (ONLY DROPPING OF PA SMITH ROAD, TURN LEFT EZINKANTOLO, KWA SHEZI RES MISSION, BACK TO LADYSMITH ROAD, TURN RIGHT MA FT TO HELPMEKAAR ROAD, TURN LEFT TO N11 TO SHEF IROUP, BACK TO HYDE STREET AND FAIRDOUGH STRE ET (DROP OFF), TURN RIGHT TO MURCHISON STREET.	ASSENGERS SIDENTS, FF AHLABATHIN PSTONE RO ET, TURN LE TURN LEFT	MILONGAMVULA, LUDIMBI PRIMARY SCHOOL, TURN LEFT ALLOWED ) KWAMANKANDANE, TO NTOKOZWENI PRIMARY ROM EZINKANTOLO BACK TO LADYSMITH ROAD, TURN RIGHT I RESIDENTS NEAR HADEBE RESIDENTS, BACK TO LADYSMITH AD, TURN LEFT TO FAIRDOUGH STREET TURN RIGHT TO HYDE EFT TO EGERTON DRIVE, TURN RIGHT TO DIAMANA STREET, TO ALEXANDRA STREET, TURN RIGHT TO LYLLE STREET, TO D INTO ILLING ROAD TAXI RANK AND RETURN ALONG THE SAME

		transport		GAZETTE
-Q		Department:		LGKZNG23-2019-SEP
4		Transport Province of KwaZulu-Natal		REGION: ALL
1)	Application Nur	nber: APP0115568	2)	Gazette Number: LGKZNG23-2019-SEP
3)	Applicant: M ZU ID NO. 75020153 Association: NT		4)	Applicant Address: 25 HILMER STR NEW GERMANY PINETOWN 3610
5)	Existing Licence ID NO. NOT APP	e Holder: NOT APPLICABLE PLICABLE	6)	Existing Licence Holder Address: NOT APPLICABLE
7)	Type of applicat	tion: NEW OPERATING LICENCE	8)	Operating Licence Number: NOTAVAILABLE
9)	Vehicle Type: M	IINIBUS	10)	1 X 15 (SEATED) + 0 (STANDING)
11)	Region: GREAT	ER NORTH		
12.1	21004R2206MY0	0049299 - DURBAN TO NTUZUMA		
	HIGHWAY (M25)			T INTO UMGENI ROAD INTO NORTH COAST ROAD INTO KWAMASHU DAD RIGHT INTO ITHENDELE DRIVE AND PROCEED TO NTUZUMA
		ARY ROAD TAXI RANK RIGHT INTO MARKET ROAD LEFT I ROAD INTO KWAMASHU HIGHWAY (M25) AND PROCEED		STREET LEFT INTO ALBERT STREET INTO UMGENI ROAD INTO D POINT ALONG ROUTES IN 5.1 ABOVE.
	TAXI RANK RIGH		NTO CANON	STREET INTO CANONGATE ROAD OR FROM CENTENARY ROAD IGATE ROAD INTO THE WESTERN FREEWAY (N3) INTO THE N2 ROUTES IN 5.1 ABOVE.
12.2	2206MY2206RK0	00049296 - NTUZUMA TO PINETOWN		
	WITHIN NTUZUN INTO THE N2 AL	A TOWNSHIP ALONG ITHENDELE DRIVE LEFT INTO NTU	ZUMA ACCE RIGHT INTC	CENTRE ALONG ANY OF THE INNER CIRCLE ROUTES 1 TO 4 EDD ROAD RIGHT INTO KWAMASHU HIGHWAY (M25) TURN RIGHT ) UMGENI ROAD (M19) INTO ST JOHNS AVENUE RIGHT INTO OLD TO THE END POINT ON HILL STREET.
		RTING POINT ABOVE ALONG THE ROUTES INDICATED AE ROAD RIGHT INTO MOODIE STREET RIGHT INTO HILL ST		I INTO THE N2 ALONG THE N2 INTO THE N3 INTO THE M13 RIGHT PROCEED TO THE END POINT ON HILL STREET.
	VOLEK ROAD LE ESCOM ROAD F LEFT INTO MAL	EFT INTO SHEPSTONE ROAD LEFT INTO REGENT STREE RIGHT INTO OLD MAIN ROAD RIGHT INTO TRAFFORD ROA	T RIGHT INT AD LEFT INT	T INTO UMGENI ROAD (M19) ALONG THE M19 RIGHT INTO OTTO TO CHELSEA AVENUE LEFT INTO CHELSEA AVENUE LEFT INTO O HILLCLIMB ROAD LEFT INTO KYALAMI ROAD INTO CIRCUIT ROAD D LEFT INTO OLD MAIN ROAD RIGHT INTO MOODIE STREET RIGHT
12.3	2206MY2206SA0	00049298 - NTUZUMA TO PHOENIX (UMHLANGA)		
	4 WITHIN NTUZU HIGHWAY RIGH DRIVE RIGHT IN ROAD AND PRO	JMA TOWNSHIP ALONG ITHENDELE DRIVE LEFT INTO NT T INTO INTO M41 LEFT INTO UMHLANGA ROCKS DRIVE IN ITO LIGHT HOUSE ROAD LEFT INTO AN ON RAMP TO THE	UZUMA ACO NTO LIGHTH M4 RIGHT	OPPING CENTRE ALONG ANY OF THE INNER CIRCLE ROUTES 1 TO CESS ROAD INTO INDUSTRIAL PARK ROAD LEFT INTO PHOENIX IOUSE ROAD LEFT INTO TANAGER WAY RIGHT INTO LAGOON INTO ARGYLE ROAD LEFT INTO UMGENI ROAD LEFT INTO UMGENI LTERNATIVE ROUTE ALONG THE M25 LEFT INTO THE N2 RIGHT
12.4	2206MY2206U20	0049297 - NTUZUMA TO VERULAM		
	WITHIN NTUZUN M25 LEFT INTO	IA TOWNSHIP ALONG ITHENDELE DRIVE LEFT INTO NTU	ZUMA ACCE	IOPPING CENTRE ALONG ANY OF THE INNER CIRCLE ROUTES ESS ROAD RIGHT INTO KWAMASHU HIGHWAY (M25) ALONG THE NTO WICK STREET LEFT INTO IRELAND STREET AND PROCEED TO
			NDUSTRIAL	PARK ROAD LEFT INTO PHOENIX HIGHWAY LEFT INTO R102 AND
15 -		NO PICKING UP OF PASSENGERS ON PHOENIX HIGHWAY	(.	
12.5	FROM KWAMAS TO THE INNER ( 6.1.1 ALTERNAT	CIRCLE ROUTES WITHIN NTUZUMA AND TO THE RANK OF	N ITHENDEL	
	DRIVE, RIGHT IN INNER CIRCLE F 6.2. BESTER'S T	NTO IBHUCU DRIVE, RIGHT INTO UMBHALANE, RIGHT INT ROUTES WITHIN NTUZUMA TAKE-OUT AND TO THE END F AXI RANK TO NTUZUMA	O IHOBHÉ / POINT ON IT	LEFT INTO NYALA ROAD, INTO UNDIYAZANA GROVE, INTO INGCEBO AVENUE, LEFT INTO INTENDELE DRIVE AND PROCEED TO THE FINENDELE DRIVE NEAR BHEKUZULU DROVE.
	ROUTE(S) 1 TO 6.3. KWAMASHU FROM KWAMAS	4 ABOVE, AND TO THE END POINT ON ITHENDELE DRIVE J CROSSROADS TO NTUZUMA HU CROSSROADS TAXI RANK, LEFT INTO MALANDELA R	AND BHEK	
		ILU DRIVE TAXI RANK.		

<b>X</b>	194			
		transport		GAZETTE
- Gr		Department: Transport		LGKZNG23-2019-SEP
	Constant Sum	Province of KwaZulu-Natal		REGION: ALL
12.6	KZN601NS11805	55 - NTUZUMA TO DURBAN		
	INGCEBO DRIVE (PICK AND DRO PASSENGERS), XAMU (PICK UP GARAGE WITH I RETURN WITH I BHEKUZULU DF NTUZUMA TAXI DINUZULU DRIV UNNAMED ROA	E PICK AND DROP, RIGHT TO MTHELEKI P), LEFT TO INGCEBO DRIVE (PICK AND RIGHT TO INTSISHO PASS NTUZUMA PC ), LEFT TO LHOBHE PICK AND DROP PA ITHENDELE DRIVE (PICK AND DROP) BUHLE BODWA WALK (PICK AND DROP) NIVE (PICK AND DROP), RETURN AND WH RANK, LEFT TO KING DINUZULU DRIVE (P (PICK AND DROP), LEFT TO XOLANI N O (PICK AND DROP), RIGHT TO NKATHA	ISI (PICK AND DROP), RIGHT TO MADAMFANA (P DROP), RIGHT TO NDIYAZANA (PICK AND DROP	), LEFT TO INGČEBO DRIVE (PICK UP TO LBHUCE (PICK UP PASSENGERS) RIGHT TC AND DROP) AND TURN BACK TO ENGEN TO BUHLE BODWA WALK (PICK AND DROP), HENDELE DRIVE (PICK AND DROP) LEFT TO HENDELE DRIVE (PICK AND DROP) PASS VA DRIVE (PICK AND DROP), RETURN TO KING IBUQUBU ROAD (PICK AND DROP), RIGHT TO
	ALTERNATIVE C	DNE		
	COAST ROAD A	ND PROCEED TO CENTENARY ROAD TA	T TO M25, RIGHT TO N2, LEFT TO INANDA ROAD XI RANK AND RETURN TO NTUZUMA ON THE SA	
	ALTERNATIVE T			
			I2, LEFT TO INANDA ROAD (M21) OFF RAMP AND JRN TO NTUZUMA ON THE SAME ROUTE.	LEFT TO UMNGENI ROAD (M19), AND
	ALTERNATIVE T	HREE:		
		A ACCESS TURN RIGHT TO M25, RIGHT COLDIERS WAY TAXI RANK AND RETURN		O ALICE STREET, RIGHT TO SOLDIERS WAY AND
	ALTERNATIVE F	OUR:		
	TO BRICKFIELD	, INTO POINT ROAD, RIGHT TO BAY TER	125, RIGHT TO N2, RIGHT TO NORTH COAST RO/ RACE, RIGHT TO STANGER STREET, LEFT TO O ID PROCEED TO SOLDIERS WAY TAXI RANK ANI	
12.7	KZN601NS11815	53 - NTUZUMA TO INDUSTRIAL PARK		
	INGCEBO DRIVE AND DROP), LE RIGHT TO INTSI ), LEFT TO IHOE ITHENDELE DRI BUHLE BODWA DRIVE (PICK AN RANK, LEFT TO AND DROP), RIG DROP), THEN LE	E PICK AND DROP, RIGHT TO MTHELEKI, FT TO INGCEBO DRIVE (PICK AND DROP ISHO PASS NTUZUMA POLICE STATION I BHE PICK AND DROP PASSENGERS), LEF IVE (PICK UP PASSENGERS) LEFT TO IVV WALK (PICK AND DROP) LEFT TO IVOND ID DROP), RETURN AND WHEN REACHIN KING DINUZULU DRIVE (PICK AND DROI FT TO XOLANI NGCOBO WALK (PICK ANI SHT TO NKATHAZO ROAD ( NEW ROAD-	TT TO ITHENDELE DRIVE (PICK AND DROP) AND DNDWE (PICK AND DROP), RIGHT TO BUHLE BO WWE (PICK AND DROP) LEFT TO ITHENDELE DRI IG SANDLWANA DRIVE, LEFT TO ITHENDELE DRI P), AND TURN TO SINAMUVA DRIVE (PICK AND D D DROP) RIGHT TO SIQUBUQUBU ROAD (PICK A PICK AND DROP, TURN RIGHT THEN IMMEDIATI LE) PICK AND DROP, TIGHT TO MES, TO HUNSLE	CK AND DROP), RIGHT TO IBHUCE DRIVE (PICK T TO INGCEBO DRIVE (PICK UP PASSENGERS), CK UP PASSENGERS) RIGHT TO XAMU (PICK UP TURN BACK TO ENGEN GARAGE WITH DWA WALK (PICK AND DROP), RETURN WITH VE (PICK AND DROP) LEFT TO BHEKUZULU IVE (PICK AND DROP) PASS NTUZUMA TAXI )ROP), RETURN TO KING DINUZULU DRIVE (PICK IND DROP), RIGHT TO UNNAMED ROAD (PICK
12.8		02 - NTUZUMA TO KWAMASHU		
	INGCEBO DRIVE AND DROP), LEI RIGHT TO INTSI ), LEFT TO IHOB ITHENDELE DRI BUHLE BODWA DRIVE (PICK AND RANK, LEFT TO (PICK AND DRO PICK AND DRO DROP), THEN LE DROPPING OF F	E PICK AND DROP, RIGHT TO MTHELEKI; FT TO INGCEBO DRIVE (PICK AND DROP ISHO PASS NTUZUMA POLICE STATION I SHE PICK AND DROP PASSENGERS, LEF IVE (PICK UP PASSENGERS) LEFT TO IVONE ID DROP), RETURN AND WHEN REACHIN KING DINUZULU DRIVE (PICK AND DROI (P), LEFT TO XOLANI NGCOBO WALK (PIC C), RIGHT TO NKATHAZO ROAD (NEW ETT TO NTUZUMA ACCESS (NHLUNGWAI	T TO ITHENDELE DRIVE (PICK AND DROP) AND ONDWE (PICK AND DROP), RIGHT TO BUHLE BO WE (PICK AND DROP) LEFT TO ITHENDELE DRI IG SANDLWANA DRIVE, LEFT TO ITHENDELE DR P), AND TURN BACK TO SINAMUVA DRIVE (PICK XC AND DROP) RIGHT TO SIQUBUQUBU ROAD (I	CK AND DROP), RIGHT TO IBHUCE DRIVE (PICK T TO INGCEBO DRIVE (PICK UP PASSENGERS), CK UP PASSENGERS) RIGHT TO XAMU (PICK UP TURN BACK TO ENGEN GARAGE WITH DWA WALK (PICK AND DROP), RETURN WITH VE (PICK AND DROP) LEFT TO BHEKUZULU IVE (PICK AND DROP) PASS NTUZUMA TAXI AND DROP), RETURN TO KING DINUZULU DRIVE PICK AND DROP), RIGHT TO UNNAMED ROAD ( DIATE LEFT TO TIFENDELE DRIVE (PICK UP AND DIN LINDA ROAD (NO PICKING UP AND
12.9	KZN601NS11844	47 - NTUZUMA TO VERULAM.		
	INGCEBO DRIVE AND DROP). LE RIGHT TO INTSI ), LEFT TO IHOE ITHENDELE DRI BUHLE BODWA DRIVE (PICK AN RANK, LEFT TO AND DROP), LIE AND DROP), RIG DROP), THEN LI	E PICK AND DROP, RIGHT TO MTHELEKI, FT TO INGCEBO DRIVE (PICK ANDDROP) ISHO PASS NTUZUMA POLICE STATION I HE PICK AND DROP PASSENGERS), LEF IVE (PICK UP PASSENGERS) LEFT TO IVONE ID DROP), RETURN AND WHEN REACHIN KING DINUZULU DRIVE (PICK AND DROI FT TO XOLANI NGCOBO WALK (PICK AND GHT TO NKATHAZO ROAD (NEW ROAD-P EFT TO NTUZUMA ACCESS (NHLUNGWA	TT O ITHENDELE DRIVE (PICK AND DROP) AND DNDWE (PICK AND DROP), RIGHT TO BUHLE BO WE (PICK AND DROP) LEFT TO ITHENDELE DRI IG SANDLWANA DRIVE, LEFT TO ITHENDELE DR	CK AND DROP), RIGHT TO IBHUCE DRIVE (PICK TO INGCEBO DRIVE (PICK UP PASSENGERS), CK UP PASSENGERS) RIGHT TO XAMU (PICK UP TURN BACK TO ENGEN GARAGE WITH DWA WALK (PICK AND DROP), RETURN WITH VE (PICK AND DROP) LEFT TO BHEKUZULU IVE (PICK AND DROP) PASS NTUZURNATAXI ROP), RETURN TO KING DINUZULU DRIVE (PICK IND DROP), RIGHT TO UNNAMED ROAD (PICK LEFT TO ITHENDELE DRIVE (PICK UP AND AND TURN TO R102 (MT. EDGE COME) PASS

	<b>transport</b> Department:         Transport         Province of KwaZulu-Natal		GAZETTE LGKZNG23-2019-SEP REGION: ALL
1)	Application Number: APP0115572	2)	Gazette Number: LGKZNG23-2019-SEP
3)	Applicant: J KUNJBEHARIE ID NO. 4310045107082 Association: DURBAN-VERULAM TAXI ASSOCIATION	4)	Applicant Address: 92 P.O. BOX VERULAM 4340
5)	Existing Licence Holder: NOT APPLICABLE ID NO. NOT APPLICABLE	6)	Existing Licence Holder Address: NOT APPLICABLE
7)	Type of application: NEW OPERATING LICENCE	8)	Operating Licence Number: LKNKZN017007
9)	Vehicle Type: MINIBUS TAXI	10)	1 X 9-16 (SEATED) + 0 (STANDING)
11)	Region: GREATER NORTH		
	FROM RANKS 55 IN BROOK STREET, RIGHT INTO RUSSELL STREET, RIG STREET BECOMING NORTHERN FREEWAY MA PROCEEDING TO LEO BO GEORGE ROAD, LEFT INTO BALCOM STREET INTO STANGER TAXI RANK FROM RANK 55 IN BROOK STREET, RIGHT INTO RUSSELL STREET, LEFT TO SPAGHETTI JUNCTION, TAKE N2 NORTH, LEFT ON R74 PROCEED SAI FROM TAXI RANK IN BALCOM STREET (STANGER) RIGHT INTO R74, ON F STREET, RIGHT INTO GREY STREET, RIGHT INTO PRINCE EDWARD STR	YD HIGHW/ C, AND RETU INTO LEOF ME AS IN 1/ RAMP N2 SO	AY, BECOMING P398, LEFT P445, RIGHT N2, R74, LEFT INTO KING JRN ALONG THE SAME ROUTE IN REVERSE. YOLD STREET BECOMING CANONGATE ROAD, RIGHT TO JOIN N3 N TO BALCOM STREET TAXI RANK, STANGER AND RETURN.
12.2	21004R22027Q10049655 - DURBAN TO STANGER FROM TAXI RANK 55 IN BROOK STREET, RIGHT INTO RUSSELL STREET, STREET BECOMING M4, LEFT ON M43 / WATSON HIGHWAY, LEFT INTO R R102 AND PROCEED TO STANGER OR VERULAM TAXI RANK AND RETUR	102, RIGHT	INTO MARKET LANE INTO TONGAAT TAXI RANK AND RETURN TO
12.3	21004R2206U200049656 - DURBAN TO VERULAM FROM RANK 62 IN PRINCE EDWARD STREET, ALONG PRINCE EDWARD S M4, LEFT OFF RAMP ON M41 PROCEED TO R102, RIGHT INTO WICK STRE ROUTE AS PER C BELOW. ALTERNATIVE SAME ROUTE AS SET OUT IN 3A, ALONG M4, LEFT ON M27 / UMDLOTI LIN THE SAME ROUTE IN REVERSE. FROM TAXI RANK IN IRELAND STREET, ALONG IRELAND STREET, RIGHT STANGER STREET, PRINCE ALFRED STREET RIGHT INTO ORDNANCE RC PRINCE EDWARD STREET INTO TAXI RANK 62.	EET, LEFT II NK ROAD, P	NTO IRELAND STREET TAXI RANK AND RETURN ALONG THE SAME ROCEED TO IRELAND STREET TAXI RANK AND RETURN ALONG

	transport Department: Transport Province of KwaZulu-Natal		GAZETTE LGKZNG23-2019-SEP REGION: ALL
		0	
1) 3)	Application Number: APP0115574 Applicant: TR NDAWONDE ID NO. 8301115608089 Association: PMBURG LONG DISTANCE TAXI ASSOCIATION	2) 4)	Gazette Number: LGKZNG23-2019-SEP Applicant Address: 211 PARK AVENUE 5 ALEZAXANDRA ROAD PIETERMARTZBURG KWA-ZULU NATAL 3201
5)	Existing Licence Holder: NOT APPLICABLE ID NO. NOT APPLICABLE	6)	Existing Licence Holder Address: NOT APPLICABLE
7) 9) 11)	Type of application: NEW OPERATING LICENCE Vehicle Type: MINIBUS Region: UMGUNGUNDLOVU	8) 10)	<b>Operating Licence Number:</b> LGKZN0403000754 1 X 15 (SEATED) + 0 (STANDING)
12.1	2100GG2207XJ10049536 - PIETERMARITZBURG - EMPANGENI (ASSOC	CIATION REST	RICTION: MAXIMUM 6 VEHICLES PER DAY)
	OUTBOUND ROUTE: FROM CHURCH ST RANK NO. 3 INTO OLD MARK ALBERT LUTHULI ST, INTO ALAN PATON ST ONTO N3, ONTO N2 TAKE EMPANGENI. INBOUND ROUTE: FROM APPROVED TAXI RANK AT EMPANGENI DIRG RD (OLD GREYTOWN RD), INTO CHURCH ST, RIGHT INTO EAST ST, L	ET ST, INTO HE E OFF RAMP AT ECTLY ONTO M EFT INTO PIET	ENRIETTA ST, RIGHT INTO JABU NDLOVU ST, LEFT INTO CHIEF MAIN RD (R34) EMPANGENI TO APPROVED TAXI RANK AT IAIN RD (R34) ONTO N2 ONTO N3 TAKE OFF RAMP AT BHAMBATHA ERMARITZ ST LEFT INTO BOSHOFF ST RIGHT INTO CHURCH ST,
12.2	RIGHT INTO OTTO ST, LEFT INTO PIETERMARITZ ST, LEFT INTO PINE INTO OLD MARKET TO CHURCH ST RANK NO 3. 2100GG2100HE10049538 - PIETERMARITZBURG - PORT SHEPSTONE		
	OUTBOUND ROUTE: FROM CHURCH ST RANK NO. 3 INTO OLD MARKET ST, INTO HENRIEI INTO ALAN PATON ST ONTO N3, ONTO N2 SOUTH BOUND, TAKE OFF SHEPSTONE, NO PICK UP AND RETURN TO PIETERMARITZBURG EM INBOUND ROUTE: FROM APPROVED TAXI RANK IN PORT SHEPSTON N3, TAKE OFF RAMP AT BHAMBATHA RD (OLD GREVTOWN RD), INTO BOSHOFF ST RIGHT INTO CHURCH ST, RIGHT INTO OTTO ST, LEFT II WEST ST, LEFT INTO LANGALIBALELE ST, INTO OLD MARKET TO CHU	RAMP AT ORI PTY. E NO PICK UP CHURCH ST, I NTO PIETERMA JRCH ST RANK	3I TOLL PLAZA ONTO MAIN RD TO APPROVED TAXI RANK IN PORT ONTO MAIN RD TO N2 NORTH BOUND AT ORIBI TOLL PLAZA, ONTO RIGHT INTO EAST ST, LEFT INTO PIETERMARITZ ST LEFT INTO RITZ ST, LEFT INTO PINE ST, LEFT INTO CHURCH ST, RIGHT INTO NO 3.
12.3	2100GG2209WC10049539 - PIETERMARITZBURG - ISIPINGO (ASSOCIA OUTBOUND ROUTE: FROM CHURCH ST RANK NO. 3 INTO OLD MARKET ST, INTO HENRIEI INTO ALAN PATON ST ONTO N3, ONTO N2 SOUTH BOUND, TAKE OFF INBOUND ROUTE: FROM APPROVED TAXI RANK AT ISIPINGO ONTO F BHAMBATHA RD (OLD GREYTOWN RD), INTO CHURCH ST, RIGHT INT INTO CHURCH ST, RIGHT INTO OTTO ST, LEFT INTO PIETERMARITZ S LANGALIBALELE ST, INTO OLD MARKET TO CHURCH ST RANK NO 3.	TTA ST, RIGHT AMP AT R102 PROSPECTON O EAST ST, LE	INTO JABU NDLOVU ST, LEFT INTO CHIEF ALBERT LUTHULI ST, PROSPECTON RD, TO APPROVED TAXI RANK AT ISIPINGO. ROAD ONTO N2 NORTH BOUND, ONTO N3, TAKE OFF RAMP AT JFI INTO PIETERMARITZ ST INTO LEFT INTO BOSHOFF ST RIGHT
12.4	2100GG21009Z10049540 - PIETERMARITZBURG - KOKSTAD (ASSOCIA	TION LIMIT: MA	AXIMUM 15 VEHICLES PER DAY)
	OUTBOUND ROUTE: FROM CHURCH ST RANK NO. 3 INTO OLD MARK ALBERT LUTHULI ST, INTO ALAN PATON ST, LEFT INTO ALEXANDRA RANK IN KOKSTAD. INBOUND ROUTE: FROM APPROVED TAXI RANK IN KOKSTAD ONTO N INTO CAMPS DRIFT RD, RIGHT ONTO EDENDALE RD, RIGHT INTO CH ST, LEFT INTO CHURCH ST TO CHURCH ST RANK NO 3.	RD, ONTO RICI N2 NORTH BOL	HMOND RD ONTO R56, N2 SOUTH BOUND, TO APPROVED TAXI
12.5	2100GG3100LL10049541 - PIETERMARITZBURG - UMZIMKHULU (ASSC	CIATION LIMIT	: MAXIMUM 8 VEHICLES PER DAY)
	OUTBOUND ROUTE: FROM CHURCH ST RANK NO. 3 INTO OLD MARKET ST, INTO HENRIET ALAN PATON ST, LEFT INTO ALEXANDRA RD, ONTO RICHMOND RD C INBOUND ROUTE: FROM APPROVED TAXI RANK AT UMZIMKHULU ON RD, RIGHT ONTO EDENDALE RD, RIGHT INTO CHURCH ST, RIGHT INT CHURCH ST TO CHURCH ST RANK NO 3.	NTO R56, TO A ITO R 56 ONTO	APPROVED TAXI RANK AT UMZIMKHULU. RICHMOND RD, INTO ALEXANDRA RD, LEFT INTO CAMPS DRIFT
12.6	2100GG2100F510049544 - PIETERMARITZBURG - NEWCASTLE (ASSO FROM CHURCH ST RANK NO 1. ONTO CHURCH ST, RIGHT INTO WES RD ONTO N3 NORTH BOUND ONTO N11 TO APPROVED TAXI RANK AT INBOUND ROUTE: FROM APPROVED TAXI RANK AT NEWCASTLE ON (GREYTOWN RD), INTO CHURCH ST, RIGHT INTO OTTO ST, LEFT INTO	T ST, RIGHT IN T NEWCASTLE TO N11, ONTO	TO VICTORIA RD, LEFT INTO CHATTERTON RD, INTO TOWN BUSH N3 SOUTH BOUND INTO OFF RAMP AT BHAMBATHA RD
12.7	2100GG2100BF10049545 - PIETERMARITZBURG - LADYSMITH (ASSOC OUTBOUND ROUTE: FROM CHURCH ST RANK NO 1. ONTO CHURCH 3 INTO TOWN BUSH RD ONTO N3 NORTH BOUND ONTO N11 TO APPRE INBOUND ROUTE: FROM APPROVED TAXI RANK AT LADYSMITH ONT (GREYTOWN RD), INTO CHURCH ST, RIGHT INTO OTTO ST, LEFT INT	ST, RIGHT INTO DVED TAXI RAN O N11 ONTO N	O WEST ST, RIGHT INTO VICTORIA RD, LEFT INTO CHATTERTON RD, IK AT LADYSMITH. 3 SOUTH BOUND, ONTO OFF RAMP AT BHAMBATHA RD
12.8	2100GG2100BF10049546 - PIETERMARITZBURG - ESTCOURT (ASSOC	IATION LIMIT: 1	1 VEHICLES PER DAY)
	OUTBOUND ROUTE: FROM CHURCH ST RANK NO 1. ONTO CHURCH 3 INTO TOWN BUSH RD ONTO N3 NORTH BOUND, OFF RAMP AT ESTO		
	INBOUND ROUTE: FROM APPROVED TAXI RANK AT ESTCOURT ONTO	0 B 103 ONTO I	

2		<b>transport</b> Department:	GAZETTE LGKZNG23-2019-SEP
ę		Transport <b>Province of KwaZulu-Natal</b>	REGION: ALL
12.9	2100GG2100191	0049547 - PIETERMARITZBURG - BERGVILLE (ASSOCIA	TION LIMIT: MAXIMUM 6 VEHICLES PER DAY)
		SH RD ONTO N3 NORTH BOUND, ONTO R74 TO APPRO	T, RIGHT INTO WEST ST, RIGHT INTO VICTORIA RD, LEFT INTO CHATTERTON RD, VED TAXI RANK AT BERGVILLE, NO PICK UP AND RETURN TO
			X UP ONTO R74 ONTO N3 SOUTH BOUND ONTO OFF RAMP AT BHAMBATHA RD PIETERMARITZ ST, INTO PINE ST TO CHURCH ST RANK NO 1.
12.10	2100GG2100LP1	0049550 - PIETERMARITZBURG - UNDERBERG VIA BUL	WER (ASSOCIATION LIMIT: MAXIMUM 12 VEHICLES PER DAY)
		UTE: FROM CHURCH ST TERMINAL NO 1 ONTO CHURC PPROVED TAXI RANK IN BULWER CONTINUE ON R617	H ST, LEFT ONTO KEAT ST, INTO EDENDALE RD INTO MR 7, LEFT INTO R 617 TO APPROVED TAXI RANK IN UNDERBURG.
	BULWER TAXI R		) R 617 TO APPROVED TAXI RANK AT BULWER. NO DROP OFF, ONLY PICK UP AT DENDALE RD, RIGHT INTO CHURCH ST, LEFT INTO EAST ST, LEFT INTO 1.
12.11	2100GG2100D51	0049551 - PIETERMARITZBURG - MATATIELE (ASSOCIA	TION LIMIT: MAXIMUM 20 VEHICLES PER DAY)
	RD, INTO RICHM INBOUND ROUT CAMPS DRIFT R	ST RANK NO. 2 ONTO CHURCH ST, LEFT INTO KEAT S' IOND RD, INTO R 56 INTO N2 BACK ONTO R 56 TO APPI E: FROM APPROVED TAXI RANK AT MATATIELE ONTO D, RIGHT INTO EDENDALE RD, RIGHT INTO CHURCH S	T, INTO EDENDALE RD, LEFT INTO CAMPS DRIFT RD, RIGHT INTO ALEXANDRA ROVED TAXI RANK AT MATATIELE. R 56 ONTO N2 ONTOR 56 INTO RICHMOND RD, INTO ALEXANDRA RD, LEFT INTO T, RIGHT INTO WEST ST, LEFT INTO LANGILEBALELE LEFT INTO OLD MARKET ITZ ST, LEFT INTO PINE ST, TO CHURCH ST RANK NO 2.
12.12	2100GG22068T0	0049557 - PIETERMARITZBURG - NEW HANOVER (ASSO	DCIATION LIMIT: MAXIMUM 10 VEHICLES PER DAY)
			TO APPROVED TAXI RANK AT NEW HANOVER, NO PICK UP OF PASSENGERS
			PICK UP PASSENGERS ONTO R33 ONTO BHAMBATHA RD INTO CHURCH ST, ST, RIGHT INTO CHURCH ST, INTO BHAMBATHA RD TO DORPSPRUIT TAXI
12.13		0049559 - PIETERMARITZBURG - MOOI RIVER (ASSOCI	ATION LIMIT: MAXIMUM 10 VEHICLES PER DAY)
	OUTBOUND RO	UTE: FROM DORPSRUIT TAXI TERMINAL ONTO BHAMB	ATHA RD ONTO N3 NORTHBOUND TO APPROVED TAXI RANK AT MOOI RIVER.
	LEFT INTO PIET		) N3 SOUTHBOUND TO BHAMBATHA RD INTO CHURCH ST, RIGHT INTO OTTO ST, I ST, RIGHT INTO WEST ST, LEFT INTO LANGALIBALELE ST LEFT INTO EAST ST,
12.14		0049560 - PIETERMARITZBURG –UMTATA	
	OUTBOUND RO	UTE:	
	FROM CHURCH ALAN PATON ST	ST RANK NO. 3 INTO OLD MARKET ST, INTO HENRIETT , LEFT INTO ALEXANDRA RD, ONTO RICHMOND RD ON	TA ST, RIGHT INTO JABU NDLOVU ST, LEFT INTO CHIEF ALBERT LUTHULI ST, INTO ITO R56, N2 SOUTH BOUND, TO APPROVED TAXI RANK AT UMTATA.
	INBOUND ROUT	E:	
	RD, RIGHT ONT		NTO R56 ONTO RICHMOND RD, INTO ALEXANDRA RD, LEFT INTO CAMPS DRIFT D WEST ST, LEFT INTO LANGALIBALELE ST, LEFT INTO RETIEF ST LEFT INTO
12.15	2100GG2100GG	00049562 - PIETERMARITZBURG – HARRISMITH	
	RD ONTO N3 NC		
		ED TAXI RANK AT HARRISMITH (NO PICK UP OF PASSE	NGERS) ONTO N3 SOUTH BOUND ONTO OFF RAMP AT BHAMBATHA RD PIETERMARITZ ST, INTO PINE ST TO CHURCH ST RANK NO 1.
12.16	2100GG11008Z1	0049563 - PIETERMARITZBURG- JOHANNESBURG	
	RD ONTO N3 NC	ST RANK NO 2 ONTO CHURCH ST, RIGHT INTO WEST S	ST, RIGHT INTO VICTORIA RD, LEFT INTO CHATTERTON RD, INTO TOWN BUSH E ST, RIGHT INTO SAUER ST, RIGHT INTO BREE ST, LEFT INTO WANDERERS ST
			IAMBATHA RD INTO CHURCH ST, RIGHT INTO OTTO ST, LEFT INTO
12.17	22068T22068T00	0049533 - PIETERMARITZBURG TO DURBAN	
	INTO ALAN PATE ALTERNATIVE C INTO CHIEF ALE RANK ON OLD M INBOUND ROUT ST, RIGHT INTO	ON ST ONTO N3, INTO OLD DUTCH RD, TO ALICE ST RA DUTBOUND ROUTE: FROM CHURCH ST RANK NO. 3 INT IERT LUTHULI ST, INTO ALAN PATON ST ONTO N3, ONT MAIN RD IN PINETOWN, NO PICKING UP, FOLLOW OLD I E: FROM ALICE STREET RANK DURBAN DIRECTLY ONT EAST ST, LEFT INTO PIETERMARITZ ST LEFT INTO BO	A ST, RIGHT INTO JABU NDLOVU ST, LEFT INTO CHIEF ALBERT LUTHULI ST, ANK DBN. O OLD MARKET ST, INTO HENRIETTA ST, RIGHT INTO JABU NDLOVU ST, LEFT IO M13, INTO OLD MAIN RD PINETOWN, DROP OFF PASSENGERS AT APPROVED VAIN RD ONTO N3, INTO OLD DUTCH RD INTO ALICE STREET RANK DURBAN. TO N3 TAKE OFF RAMP AT BHAMBATHA RD (OLD GREYTOWN RD), INTO CHURCH SHOFF ST RIGHT INTO CHURCH ST, RIGHT INTO OTTO ST, LEFT INTO SHOFF ST, RIGHT INTO CHURCH ST, RIGHT INTO OLD MARKET TO CHURCH

		<b>transport</b> Department: Transport Province of KwaZulu-Natal	GAZETTE LGKZNG23-2019-SEP REGION: ALL
12.18	2100GG21008Q1	0049542 - PIETERMARITZBURG - IXOPO (ASSOCIAT	ION LIMIT: MAXIMUM 20 VEHICLES PER DAY)
	ALAN PATON ST INBOUND ROUT	ST RANK NO. 3 INTO OLD MARKET ST, INTO HENRI , LEFT INTO ALEXANDRA RD, ONTO RICHMOND RD E: FROM APPROVED TAXI RANK AT IXOPO ONTO R E. RD, RIGHT INTO CHURCH ST, RIGHT INTO WEST	ETTA ST, RIGHT INTO JABU NDLOVU ST, LEFT INTO CHIEF ALBERT LUTHULI ST, INTC ONTO R56, TO APPROVED TAXI RANK AT IXOPO. 56 ONTO RICHMOND RD, INTO ALEXANDRA RD, LEFT INTO CAMPS DRIFT RD, RIGHT ST, LEFT INTO LANGALIBALELE ST, LEFT INTO RETIEF ST LEFT INTO CHURCH ST
12.19	2100GG2100I910	0049543 - PIETERMARITZBURG - RICHMOND (ASSO	IATION LIMIT: MAXIMUM 18 VEHICLES PER DAY)
	ALAN PATON ST INBOUND ROUT RIGHT ONTO ED	ST RANK NO. 3 INTO OLD MARKET ST, INTO HENRI , LEFT INTO ALEXANDRA RD, ONTO RICHMOND RD E: FROM APPROVED TAXI RANK AT RICHMOND ON	ETTA ST, RIGHT INTO JABU NDLOVU ST, LEFT INTO CHIEF ALBERT LUTHULI ST, INTO ONTO R56, TO APPROVED TAXI RANK AT RICHMOND. TO R 56 ONTO RICHMOND RD, INTO ALEXANDRA RD, LEFT INTO CAMPS DRIFT RD, WEST ST, LEFT INTO LANGALIBALELE ST, LEFT INTO RETIEF ST LEFT INTO
12.20	2100GG21006S1	0049552 - PIETERMARITZBURG - GREYTOWN (ASSO	CIATION LIMIT: 25 VEHICLES PER DAY)
	OUTBOUND ROU	JTE: FROM DORPSPRUIT TAXI TERMINAL ONTO BH	AMBATHA RD ONTO R33 TO APPROVED TAXI RANK IN GREYTOWN.
			TO R33 ONTO BHAMBATHA RD INTO CHURCH ST, LEFT INTO WEST ST LEFT INTO NTO BHAMBATHA RD TO DORPSPRUIT TAXI TERMINAL.
12.21	2100GG2207KA1	0049555 - PIETERMARITZBURG - KRANSKOP (ASSC	CIATION LIMIT: MAXIMUM 10 VEHICLES PER DAY)
	OUTBOUND ROU	JTE: FROM DORPSPRUIT TAXI TERMINAL ONTO BH	AMBATHA RD ONTO R33 ONTO R74 TO APPROVED TAXI RANK IN KRANSKOP.
			O R74 ONTO R33 ONTO BHAMBATHA RD INTO CHURCH ST, LEFT INTO WEST ST IURCH ST, INTO BHAMBATHA RD TO DORPSPRUIT TAXI TERMINAL.

		<b>transport</b> Department: Transport Province of KwaZulu-Natal		GAZETTE LGKZNG23-2019-SEP REGION: ALL		
1)	Application Num	<b>iber:</b> APP0115578	2)	Gazette Number: LGKZNG23-2019-SEP		
3)	Applicant: JOH I ID NO. 56021155 Association: MA		4)	Applicant Address: P.O BOX 60832 INGQAYIZIVELE		
5)	Existing Licence ID NO. NOT APP	e Holder: NOT APPLICABLE LICABLE	6)	2957 Existing Licence Holder Address: NOT APPLICABLE		
7)	Type of applicat	ion: NEW OPERATING LICENCE	8)	Operating Licence Number: LGKZN0103000526		
9)	Vehicle Type: M	INIBUS	10)	1 X 15 (SEATED) + 0 (STANDING)		
11)	Region: AMAJUE	ЗА				
12.1	FROM NEWCAST ACROSS TERMIN PROCEED STRA TURN LEFT AT C	NUS STREET, INTO VOORTREKKER STREET, TURN I IGHT VIA ARBOR PARK SUBURBS, TURN LEFT ENTE	LEFT AT KIRKLAN ER N11 ROAD PRO TURN THE SAME	I NEWCASTLE TAXI RANK IN NEWCASTLE PROCEED STRAIGHT ID STREET, TURN RIGHT AT ALLAN STREET (MAIN STREET) OCEED STRAIGHT, TURN RIGHT INTO P483 PROCEED STRAIGHT ROAD TO CAVERN ROBOT, TURN LEFT AT ROBOT, ENTER P483 I ENTER R34 ROAD PROCEED.		
12.2	FROM NEWCAST TURN RIGHT TO	N11, TURN LEFT TO HELPMEKKAR, TURN TO PETEI	RS ROAD, TURN	LEFT TO KIRKLAND STREET, TURN RIGHT ENTER ALLEN STREET, RIGHT TO COLENSE ROAD, TURN LEFT TO R103, ENTER RT TAXI RANK. RETURN WITH THE SAME ROUTE TO NEWCASTLE.		
12.3	FROM NEWCAST TURN RIGHT EN			ENTER VOORTREKKER STREET TURN LEFT AT KIRKLAND STREET, T, TURN LEFT ENTER LADYSMITH APPROVED TAXI RANK RETURN		
12.4	FROM NEWCAST STREET, TURN F INDUSTRIAL, TU	RIGHT ENTER ALLEN STREET, TURN LEFT TO N11, T	URN LEFT TO HE TURN LEFT TO C	ENTER VOORTREKKER STREET, TURN LEFT TO KIRKLAND ELPMEKKAR ROAD, TURN RIGHT TO PETERS ROAD THROUGH HURCH STREET, TURN LEFT TO EAST STREET ENTER EWCASTLE.		
12.5	FROM NEWCAST KIRKLAND STRE PETERS ROAD,	ET, TURN RIGHT ENTER ALLEN STREET PROCEED TURN RIGHT TO COLENSO ROAD, TURN LEFT TO R GHT TO MNGENI ROAD ENTER APPROVED DURBAN	STRAIGHT, TURN 103, TURN LEFT 1	TURN RIGHT AT VOORTREKKER STREET, TURN LEFT INTO I RIGHT TO N11, TURN LEFT TO HELPMEKKAR, TURN RIGHT TO TO N3, TURN LEFT TO ALICE STREET, TURN LEFT TO ALBERT NER OF UMNGENI ROAD AND OSBORN ROAD. RETURN WITH THE		
12.6	FROM MADADEN	0057631 - MADADENI TO ALL SECTIONS NI SHOPRITE SHOPPING CENTRE TO ALL SECTIONS PRITE SHOPPING CENTRE.	WITHIN MADADE	ENI TOWNSHIP. PICK AND DROP TO AND FROM AND TURN TO		
12.7	FROM TAXI RAN STREET, PROCE TURN RIGHT INT STRAIGHT VIA A	ED STRAIGHT TURN RIGHT AT DRAKENSBURG DRI O AMETHYST ROAD PROCEED STRAIGHT TURN RIG	EKKER STREET VE PROCEED ST GHT AT DRAKEN	TURN LEFT INTO KIRKLAND STREET, TURN LEFT INTO ALLEN RAIGHT, VIA MONTE VISTA, TURN LEFT INTO AQUAMARINE DRIVE, SBURG DRIVE, TURN LEFT INTO VICTORIA ROAD PROCEED OBOT INTO ALLEN STREET PICK AND DROP TO AND FROM.		
12.8	MADADENI TO S FROM MADADEN UTRECHT, TURN RIVER ENTER R STRAIGHT VIA B ENTER R618 RO.	2100F522076I10057639 - NEWCASTLE TO NONGOMA MADADENI TO SECTION 6 IN NEWCASTLE TO NONGOMA. FROM MADADENI SECTION 6 PROCEED STRAIGHT TO CAVAN FARM ROBOT, TURN LEFT ROAD INTERSECTION ENTER P483 ROAD, VIA OSIZWENI TO UTRECHT, TURN RIGHT AT UTRECHT ROAD INTERSECTION ENTER R34 ROAD PROCEED STRAIGHT VIA NHLAZADELO SCHOOL, TURN LEFT AT BLOOD RIVER ENTER R33 AND R34 TO VRYHEID PROCEED STRAIGHT AT CROSS ROADS BEFORE REACHING VRYHEID ON REACHING R34 ROAD PROCEED STRAIGHT VIA BHEKUZULU TOWNSHIP ENTER R69 ROAD LOUWSBURG, PROCEED STRAIGHT VIA DRIEFONTEIN, VIA CORONATION, TURN RIGHT ENTER R618 ROAD VIA NGOME FOREST, VIA BENEDICT HOSPITAL TO NONGOMA TOWN PROCEED STRAIGHT ENTER NONGOMA TAXI RANK, RETURN				
12.9	SAME ROUTE TO MADADENI SECTION 6 AND NEWCASTLE. 2100F521005B10057640 - NEWCASTLE TO EMPANGENI. FROM MADADENI SECTION 6 AND NEWCASTLE TAXI RANK. FROM NEWCASTLE TAXI RANK PROCEED ACROSS TERMINUS STREET INTO VOORTREKKER STREET, TURN LEFT AT KIRKLAND STREET, TURN RIGHT AT ALLEN STREET PROCEED STRAIGHT VIA ARBOR PARK SUBURB, TURN LEFT INTO N11 ROAD PROCEED STRAIGHT TURN RIGHT TO P483 ROAD VIA BLAAUBOSCH OSIZWENI TO UTRECHT, TURN RIGHT AT UTRECHT ROAD INTERSECTION ENTER R34 ROAD PROCEED STRAIGHT TURN LEFT AT BLOORIVER ENTER R33 ROAD AND R34 PROCEED STRAIGHT VIA STLWATER BP GARAGE ON ROAD TO VRYHEID, TURN RIGHT AT CROSS ROADS BEFORE ENTERING VRYHEID PROCEED ON R34 ROAD VIA VRYHEID PROCEED STRAIGHT VIA MELMOTH, TURN LEFT AT ENKWALINI NDUNDULU AREA PROCEED STRAIGHT ON R34 ENTER EMPANGENI MAIN ROAD TURN RIGHT AT BOXER SHOPPING CENTER ENTER 7A? TAXI RANK EMPANGENI, RETURN SAME ROUTE TO MADADENI SECTION 6 NEWCASTLE.					
12.10	FROM NEWCAST			TO 34 KIRKLAND STREET AND TURN LEFT TO 31 ALLEN STREET 3 WITH BACK STREET FRANKFORT WITH RIGHT AND TURN RIGHT		
	NAMAHADI STRE	EET ENTER INTO APPROVED TAXI RANK IN FRANKF				
12.11	FROM NEWCAST	OLKRUST ENTER VOLKRUST WITH LAINGSNEK STR		IRKLAND STREET AND TURN LEFT TO 31 ALLEN STREET AND JOIN FOORT ENTER WITH SCHEDING STREET INTO APPROVED TAXI		
12.12	2100F52202BQ00	0057662 - NEWCASTLE TO NORMANDEEN				
		TLE TAXI RANK EXIT WITH TERMINUS STREET TURN TH ROAD P39 TO NORMANDIEN PICK AND DROP RE		HERLAND STREET TURN RIGHT WITH SCOTT STREET TO SAME ROUTE.		

transport GAZETTE Department: LGKZNG23-2019-SEP Transport **REGION: ALL** Province of KwaZulu-Natal 12.13 2202BQ2207B500057663 - NEWCASTLE TO UTRECHT FROM NEWCASTLE TAXI BANK WITH VOORTBEKKER STBEET TUBN LEFT TO 34 KIRKLAND STBEET AND TUBN LEFT TO 31 ALLEN STBEET AND TUBN LEFT TO JOIN N11 ROAD TURN RIGHT TO UTRECHT ROAD AND TURN LEFT TO UTRECHT INTO APPROVED TAXI RANK AND RETURN BACK USING THE SAME ROUTE 12.14 2100F521004P10057664 - NEWCASTLE TO DUNDEE. FROM NEWCASTLE APPROVED TAXI RANK PROCEED ACROSS TERMINUS STREET, ENTER VOORTREKKER STREET TURN LEFT TO KIRKLAND STREET TURN RIGHT ENTER ALLEN STREET, PROCEED TURN LEFT TO N11 PROCEED STRAIGHT TURN LEFT TO R621 VIA NDH ENTER PROCEED STRAIGHT VIA HUTTERNSPRUT TURN LEFT TO DUNDEE ENTER LANDMAN STREET TURN LEFT ENTER DUNDEE APPROVED TAXI RANK RETURN WITH SAME ROUTE TO NEWCASTLE. 12.15 2202BR2202BR00057620 - MADADENI (JOBSTOWN / EMASONDEZA) TO MADADENI FROM KWADANISA STOP JOBSTOWN, TURN RIGHT ON ROAD D1335, VIA ZUKA TRUST FARM, TURN LEFT JOBSTOWN SCHOOL AND ISIKHALISEZWE S. PRIMARY SCHOOL, PROCEED ACROSS THEKU RIVIA MASKRAAL PROCEED STRAIGHT, ENTER SECTION MADADENI, TURN RIGHT AT ISCOR HOSTEL, VIA ISCOR HOSTEL (INGQA'I HOSTEL) PROCEED STRAIGHT TURN LEFT AT EMATSHENI AMHLOPHE, TURN RIGHT AT CORNER HOUSE KWAMDLALOSE PROCEED STRAIGHT TURN LEFT SHOPRITE CHECKERS ENTER CHECKERS APPROVED TAXI RANK OFF.LOAD AND RETURN WITH SAME ROUTE TO MASONDEZA. ALTERNAIVE ROUTE FROM KWAMDLALOSE CORNER HOUSE PROCEED STRAIGHT VIA CHECKERS SHOPPING CENTER, VIA SECTION 3 CLINIC, TURN RIGHT AT ROAD INTERSECTION PROCEED STRAIGHT VIA KWASIBALI TURN LEFT AT METHODIST CHURCH PROCEED STRAIGHT VIA SECTION 1 TAXI RANK VIA EKHUZANI, VIA EMBONGOLWENI, VIA BY GARAGE, VIA IKHWEZI SECTION, VIA MADADENI POLICE STATION AT THE ROBOT TURN LEFT PROCEED STRAIGHT ENTER MAGISTRATE AND WELFARE OFFICE PARKING AND LOAD / OFFLOAD. RETURN THE SAME ROUTE TO MADADENI CHECKERS MADADENI CHECKERS 12.16 2202BR2202BR00057621 - MADADENI TO MADADENI (SIBHASHA KILBARCHAN) FROM NEWCASTLE TAXI RANK, TURN LEFT INTO TERMINUS STREET, TURN RIGHT AT VOORTREKKER STREET, TURN LEFT AT KIRKLAND STREET, AND TURN RIGHT AT ALLEN STREET. ALTERNATIVE FROM NEWCASTLE TAXI RANK, TURN RIGHT AT TERMINUS STREET, TURN LEFT AT SUTHERLAND STREET, TURN LEFT AT HOSPITAL VIA PROVINCIAL HOSPITAL NEWCASTLE PRISON TURN RIGHT INTO ALLEN STREET, PROCEED TURN RIGHT INTON11 LADYSMITH ROAD, TURN RIGHT TO INDIAN VILLAGE RETURN SAME ROUTE ACROSS N11, LEFT INTO KILBARCHEN VILLAGE, TURN LEFT AT 4TH AVENUE RETURN SAME ROUTE TURN LEFT INTO INGAGANE ROAD, TURN LEFT TO KILBARCHEN GOLF CLUB RETURN SAME ROUTE TURN LEFT, AT BUTHELEZI STREET VIA OLD POWERSTATION. PROCEED STRAIGHT INTO INGAGANE TOWNSHIP TURN LEFT INTO INGAGANE CLUB INTO 3RD AVENUE AT INGAGANE TOWNSHIP OFFICE RETURN WITH SAME ROUTE TO MADADENI. ALTERNATIVE. ROUTE FROM NEWCASTLE TAXI RANK PROCEED ACROSS TERMINUS STREET, TURN LEFT AT VOORTREKKER STREET, TURN RIGHT AT KIRKLAND STREET, PROCEED STRAIGHT TURN LEFT AT SUTHERLAND STREET VIA PICK N PAY SHOPPING CENTER VIA TECHNIKON SA. TURN LEFT AT HOSPITAL STREET PROCEED STRAIGHT TURN RIGHT ALLEN STREET VIA ARBOR PARK SUBURB, TURN LEFT ENTER N11 TURN RIGHT INTO P483 ROAD TO MADADENI, OSIZWENI AND UTRECHT, TURN RIGHT KARBOCHEM VIA KARBOCHEM PROCEED STRAIGHT VIA ROY POINT CEMETERY, PROCEED STRAIGHT ENTER VEZIBUHLE SETTLEMENT (KNOWN AS EMPONGPONGWENI) RETURN WITH THE SAME ROUTE TO NEWCASTLE APPROVED TAXI RANK. ALTERNATIVE TO ROUTE 11TURN RIGHT TO BALLANGEIGCH AND RETURN AND TURN LEFT TO VEZIBUHLE. 2202BR2202BS00057622 - MADADENI TO OSIZWENI FROM MADADENI TO OSIZWENI TOWNSHIP FROM MAGISTRATE OFFICE, MADADENI TOWNSHIP, TURN LEFT ENTER ROAD BETWEEN SECTION 2 AND MUNICIPALITY OFFICES. TURN RIGHT AT BE GARAGE PROCEED STRAIGHT VIA IMBONGOLWENI CHURCH, VIA KHUZANI SHOPPING CENTRE VIA METHODIST CHURCH. SECTIONS 1 PROCEED STRAIGHT AT FOUR WAY STOP ON ROAD BETWEEN RIVERSIDE HOUSES AND SECTION 3 TURN RIGHT AT KWAMABOYA. VIA EHASHINI STOP. VIA ST HOHN CHURCH, TURN RIGHT AT CHECKERS SHOPPING CENTRE VIA CLINIC SECTION 3, TURN RIGHT AT KWAMABOYA. VIA EHASHINI STOP. VIA ST HOHN CHURCH, TURN RIGHT AT CHECKERS SHOPPING CENTER VIA CLINIC SECTION 3, TURN RIGHT CLINIC, AND PROCEED VIA MADADENI LIBRARY, VIA BEER WHOLESALE DEPORT, VIA MAZIBUVE TESTING STATION. PROCEED STRAIGHT, AT ZENZELE SHOPPING CENTER, TURN RIGHT AND TURN LEFT VIA MADADENI HOSPITAL ROAD BETWEEN SECTION 6 AND MADADENI HOSPITAL, TURN LEFT AT AMAZULU HIGH SCHOOL, TURN RIGHT AT ROAD INTERSECTION (ROAD BETWEEN SECTION 6 AND MADADENI HOSPITAL, TURN LEFT AT MILE STOP, VIA BLAAUBOSCH AREA, TURN RIGHT AT EMPANGENI, TURN LEFT AT THE ROBOT ENTER ROAD TO OSIZWENI AND UTRECHT VIA NINE MILE STOP, VIA BLAAUBOSCH AREA, TURN RIGHT AT EMPANGENI, TURN LEFT AT THE ROBOT ENTER ROAD TO OSIZWENI AND UTRECHT VIA NINE MILE STOP, VIA BLAAUBOSCH AREA, TURN RIGHT AT EMPANGENI, TURN LEFT AT THE ROBOT ENTER ROAD TO OSIZWENI AND UTRECHT VIA NINE MILE STOP, VIA BLAAUBOSCH AREA, TURN RIGHT AT EMPANGENI, TURN LEFT AT THE NOBOT ENTER ROAD TO OSIZWENI AND UTRECHT VIA NINE MILES STOP, VIA BLAAUBOSCH AREA, TURN RIGHT AT EMPANGENI, TURN LEFT AT THE NOBOT ENTER ROAD TO OSIZWENI AND UTRECHT VIA NINE MILES STOP, VIA BLAAUBOSCH AREA, TURN RIGHT AT ROAD INTERSECTION VIA OSIZWENI BUSINESS ARE, VIA POST OFFICE (OSIZWENI) AND S.A.P.S. STATION, TURN LEFT PROCEED STRAIGHT, TURN RIGHT AT ROAD INTERSECTION VIA OSIZWENI BUSINESS ARE, VIA POST OFFICE (OSIZWENI) AND S.A.P.S. STATION, TURN LEFT TRUR NIGHT AT ROAD INTERSECTION VIA OSIZWENI BUSINESS ARE, VIA POST OFFICE (OSIZWENI) AND S.A.P.S. STATION, TURN LEFT 12.17 2202BR2202BS00057622 - MADADENI TO OSIZWENI (RURAL AREA) VIA MILLENNIUM CASH STORE. EMPOMPINI RETURN SAME ROUTE TO MADADENI TOWNSHIP 12.18 2100F52202BQ00057623 - NEWCASTLE TO NEWCASTLE (IMPONDO/BAHLOKAZI) FROM NEWCASTLE APPROVED TAXI RANK, TURN RIGHT AT TERMINUS STREET, TURN LEFT AT GURTHERLAND STREET, TURN RIGHT AT SCOTTS STREET, VIA PICK N PAY SHOPPING CENTRE, PROCEED STRAIGHT VIA CAPRICORNA HOTEL, ENTER BOUNDARY STREET AT LENOXTON TOWNSHIP, PROCEED VIA CALTEX GARAGE (PETROL), VIA RICHVIEW CIVIC HALL, VIA BABS SCRAP YARD, VIA NCANDU COMBINED SCHOOL, TURN LEFT AT CHEMSFORD ROAD, VIA FARMERS ASSOCIATION AUCTION SALE, TURN RIGHT TO ROAD D502 TO EKUSENI YOUTH DEVELOPMENT CENTRE, ENTER CHEMPSFORD ROAD, PROCEED STRAIGHT. AT CHEMPSFORD DAM, TURN RIGHT INTO ROAD R621 TO BAHLOKAZI HIGH SCHOOL, RETURN WITH THE SAME ROAD R621 FROM HAIGH SCHOOL VIA CHEMSFORD WATER WORKS. RETURN WITH THE SAME ROUTE FROM GIJIMA SCHOOL R621, TURN RIGHT AT CHELMSFORD DAM. RETURN WITH THE SAME ROUTE TO NEWCASTLE APPROVED TAXI RANK. 12.19 2202BB2100E500057624 - MADADENI TO NEWCASTLE FROM P1 SECTION 7(P) PROCEED STRAIGHT TO KWAMAKHULUKHULU SUPERMARKET, TURN LEFT AT THE CORNER PROCEED STRAIGHT, TURN RIGHT ENGULUBENI OR KUSAKUSA ENTER M-SECTION 7, VIA EYAKHO SHOPPING COMPLEX PROCEED STRAIGHT VIA EKHAMDUZE STORE, TURN LEFT AT LOKOTHWAYO BRICK & TILE SUPPLY, TURN RIGHT AT EKHAMDUZELIQUOR STORE ENTER L SECTION PROCEED, STRAIGHT TURN RIGHT, AT INTERSECTION, ENTER ROAD BETWEEN SECTION 7 (LO AND SECTION 6, TURN LEFT PROCEED STRAIGHT, VIA AMAZULU HIGH SCHOOL, TURN LEFT AT EYETHU MOTORS SPARES. PROCEED STRAIGHT ON ROAD BETWEEN MADADENI HOSPITAL AND SECTION 6, TURN LEFT AT ZENZELE SHOPPING CENTRE ENTER ROAD BETWEEN SECTION 5 MADADENI HOSPITAL, PROCEED STRAIGHT TURN RIGHT ENTER ROAD SECTION 5 AND OPEN VELD, VIA CRIPPLE CENTRE, VIA CIRCUIT OFFICE, VIA AMAJUBA TECHNOLOGY CENTRE PROCEED STRAIGHT TURN LEFT, VIA AMAJUBA COLLEGE, VIA MAGISTRATES OFFICE, VIA MADADENI POLICE STATION PROCEED STRAIGHT ACROSS ROBOT, TURN LIGHT AND ADAD. TO NEWCASTLE, VIA MAGINTATES OFFICE, VIA MADADENI POLICE STATION PROCEED STRAIGHT ACROSS ROBOT, TURN RIGHT ENTER ROAD SECTION S AND OPEN VELD, VIA CHARDBOT VEHICLE TESTING ENTER HARDWICK STREET, TURN OR PROCEED STRAIGHT TURN LEFT, VIA AMAJUBA COLLEGE, VIA MATUKUSA NEW SETTLEMENT, TURN RIGHT KEYMAY ROBOT ENTER ASIPHEPHE ROAD PROCEED STRAIGHT TURN RIGHT AT ROBOT INTO FARADAY STREET, VIA KADBRO VEHICLE TESTING ENTER HARDWICK STREET, TURN OR PROCEED STRAIGHT, VIA VLAM CRESCENT TURN RIGHT AT HARDWICK STREET, TURN CEED STRAIGHT VIA ENGLE HARDWICK STREET PROCEED STRAIGHT, VIA VLAM CRESCENT TURN RIGHT AT HARDWICK STREET, TURN LEFT AT KINKLAND STREET, TURN RIGHT AT VOORTREKKER STREET PROCEED STRAIGHT, TERMINUS ENTER APPROVED NEWCASTLE TAXI RANK. RETURN SAME ROUTE TO P1 SECTION7.

		<b>transport</b> Department: Transport Province of KwaZulu-Nat	al <b>GAZETTE</b> LGKZNG23-2019-SEP REGION: ALL
12.20	FROM APPROVE KIRKLAND STRE INTO P483 ROAL BLOOD RIVER P	EET, TURN RIGHT AT ALLEN STREET D VIA OSIZWENI TO UTRECHT, TURN ROCEED STRAIGHT ACROSS R33 R0	EED STRAIGHT ACROSS TERMINUS STREET INTO VOORTREKKER STREET, TURN LEFT AT PROCEED STRAIGHT, VIA ARBOR PARK SUBURB. TURN LEFT ENTER N11 ROAD, TURN RIGHT RIGHT AT UTRECHT ROAD INTERSECTION ENTER ROAD R34 ROAD. PROCEED STRAIGHT AT JAD ENTER P54 ROAD TO NQUTHU, TURN LEFT AT KWAGRACE SHOPPING CENTRE PROCEED EFT TO MONDLO TAXI RANK. RETURN SAME ROUTE TO NEWCASTLE.
12.21	FROM APPROVE KIRKLAND STRE RIGHT INTO P48	EET, TURN RIGHT AT ALLEN STREET 33 ROAD VIA OSIZWENI ROAD TO UTI R CROSSROAD PROCEED ACROSS I	EED STRAIGHT ACROSS TERMINUS STREET INTO VOORTREKKER STREET, TURN LEFT AT PROCEED STRAIGHT, VIA ARBOR PARK SUBURB, TURN LEFT ENTER N11 ROAD THEN TURN TECHT, TURN RIGHT AT UTRECHT ROAD INTERSECTION ENTER R34 ROAD. PROCEED STRAIGHT R33 ROAD ENTER P54 ROAD TO NQUTHU APPROVED TAXI RANK DESTINATION, RETURN SAME
12.22	FROM NEWCAS KIRKLAND STRE STRAIGHT, TUR STRAIGHT, TUR PROCEED STRA	EET, TURN RIGHT AT ALLEN STREET N RIGHT INTO P483 VIA OSIZWENI T( N LEFT AT BLOOD RIVER ENTER R33	ERSBURG T ACROSS TERMINUS STREET INTO VOORTREKKER STREET PROCEED STRAIGHT, TURN LEFT AT PROCEED STRAIGHT VIA ARBOR PARK SUBURB, TURN LEFT ENTER N11 ROAD PROCEED D UTRECHT, TURN RIGHT AT UTRECHT ROAD INTERSECTION ENTER R34 ROAD PROCEED ROAD AND R34 PROCEED STRAIGHT TO VRYHEID, TURN LEFT AT STILWATER BP GARAGE TERSBURG TURN RIGHT AT KRUGER STREET PROCEED STRAIGHT ENTER PAULPIETERSBURG
12.23	FROM NEWCAS (MAIN STREET) OSIZWENI, UTR INTERSECTION PROCEED ON R	PROCEED STRAIGHT TO ARBOR PAI ECHT TURN RIGHT AT UTRECHT RO/ ENTER R33 AND R34 PROCEED STR 34 TO BHEKZULU TOWNSHIP ENTER	A ACROSS TERMINUS STREET TURN LEFT AT KIRKLAND STREET TURN RIGHT AT ALLEN STREET RS SUBURB TURN LEFT ENTER N11 ROAD, PROCEED STRAIGHT TURN RIGHT INTO P483 TO AD INTERSECTION ENTER R34 ROAD PROCEED STRAIGHT TURN LEFT AT BLOODRIVER ROAD AIGHT TO STILWATER BP GARAGE TURN RIGHT AT CROSS ROAD BEFORE REACHING VRYHEID R69 ROAD TO LOUWSBURG TURN LEFT AT ROAD INTERSECTION ENTER R66 ROAD TO MAGUDU, NTER PONGOLA TAXI RANK RETURN SAME ROUTE TO NEWCASTLE.

		<b>transport</b> Department: Transport Province of KwaZulu-Natal		GAZETTE LGKZNG23-2019-SEP REGION: ALL
1)	Application Nu	mber: APP0115579	2)	Gazette Number: LGKZNG23-2019-SEP
3)	Applicant: MN I ID NO. 5801105 Association: PI		4)	Applicant Address: N470 UMLAZI T/SHIP UMLAZI KWAZULU NATAL 4031
5)	Existing Licence ID NO. NOT API	e Holder: NOT APPLICABLE PLICABLE	6)	Existing Licence Holder Address: NOT APPLICABLE
7)	Type of applica	tion: NEW OPERATING LICENCE	8)	Operating Licence Number: NOTAVAILABLE
9)	Vehicle Type: N	NIDIBUS	10)	1 X 22 (SEATED) + 0 (STANDING)
11)	Region: DURBA	AN WEST		
12.1	2206RK21004R0	00049630 - PINETOWN TO DURBAN		
	ROAD ALONG E BECOMES SARI STREET, RIGHT STREET, LEFT I	BARTLETT ROAD, STAPPLETÓN ROAD, ENTABENI ROAD ANE NIA ROAD INTO UMBILO (R102), RIGHT INTO BEREA ROAD, I	O CARVEL NTO LAN T INTO A	STREET, RIGHT INTO CROMPTON STREET, LEFT INTO UNDERWOOL L ROAD TO MAIN ROAD (M5) AND PROCEED ALONG MS WHICH CERS ROAD, LEFT INTO WARWICK AVENUE, RIGHT INTO ALICE LIWAL STREET, LEFT INTO ORDNANCE ROAD, INTO LEOPOLD
	RETURN.			
	SWALES DRIVE ROAD, UNDERV	), RIGHT INTO SARNIA ROAD (M5) TO ROSSBURGH TAXI RA	NK 95 ÁN	OUTHERN FREEWAY, TAKE OFF RAMP RIGHT INTO M7 (EDWIN D RETURN ALONG SARNIA ROAD (M5) WHICH BECOMES MAIN T, RIGHT INTO HILL STREET, LEFT INTO LINK ROAD AND PROCEED
	ALTERNATIVE.			
		IK 95 IN MARKET ROAD FOLLOW THE SAME ROUTE AS IN 1. I INTO AND ALONG STELLA ROAD UNTIL ITS JUNCTION WITI		THE INTERSECTION BETWEEN SARNIA AND STELLA ROAD THEN ROAD AND PROCEED TO LINK ROAD TAXI RANK AS IN 1.1.
12.2	2206RK21004R0	00049691 - PINETOWN TO DURBAN.		
	AND PROCEED AND TURN LEF ROAD AND PRO RETURN TO N3	TO JOIN N3 TO DURBAN. UPON ENTERING DURBAN PROCE T OFF THE N3 AT TOLLGATE TO DROP OFF ONLY. RETURN ( DCEED TO RANK 122 TO DROP OFF AND PICK UP PASSENGE	ED LEFT ONTO N3 ERS. S HIGHW	ET INTO OLD MAIN ROAD (M31) AN PROCEED TO JOIN INTO M13 TO BRICK FIELD ROAD TO DROP OFF ONLY AND RETURN INTO N3 AND PROCEED TO OLD DUTCH ROAD, TURN RIGHT INTO MARKET AY AND PROCEED ALONG M13 INTO OLD MAIN ROAD (M31)AND REET.
	ALTERNATIVE 1	I.		
	BECOMING JAN	TOWN TAXI RANK, INTO HILL STREET, INTO ANDERSON RO I SMUTS HIGHWAY, LEFT INTO BEREA ROAD NORTH AND PI LONG THE SAME ROUTE IN REVERSE.	AD, RIGH ROCEED	IT INTO OLD MAIN ROAD (M31) AND PROCEED ALONG (M31 TO M13 TO OLD DUTCH ROAD, RIGHT INTO MARKET ROAD TO RANK 122
12.3	2206RK22065P0	00049688 - PINETOWN TO HAMMERSDALE		
	MAIN RD, RIGH EMBERTON TAX TO CLIFFDALE WALLERS GAR/ PASSENGERS-( TO UNIT 3 (C) T	T INTO M13 PROCEED TO KLOOF TAXI STOP-DROPPING -TU KI STOP DROPPING AND PICKING UP PASSENGERS -TO PC TAXI STOP DROPPING AND PICKING UP PASSENGERS -ON AGE TAXI STOP DROPPING AND PICKING UP PASSENGERS- CROSS THE BRIDGE TOWARDS MPUMALANGA T/SHIP TURN	O GILLITS DLO PON THE N3 A HAMMAF I LEFT TC 4(D) TAXI	) UNIT 6(H) TAXI STOP DROPPING AND PICKING UP PASSENGERS- STOP DROPPING AND PICKING UP PASSENGERS-UNIT 1 (A), BACK
	NB : ROUTE TO PER DAY.	BE OPERATED STRICTLY IN ACCORDANCE WITH AGREEME	ENT WITH	I MPUMALANGA TAXI ASSOCIATION – LIMITED TO 37 VEHICLES
	1.2 PINETOWN	TAXI RANK TO HAMMARSDALE INDUSTRIAL AREA.		
	RIGHT INTO M1 DROPPING AND PASSENGERS- INTERCHANGE, LEFT TOWARDS DROPPING AND	3 PASS KLOOF, DROOPING AND PICKING UP PASSENGERS PICKING UP PASSENGERS, TO EMBERTON DROPPING ANN JOINING N3 CLIFFDALE TAXI STOP DROPPING AND PICKING LEFT INTO P385 DROPPING AND PICKING UP PASSENGER3	, TO MAY D PICKING G UP PAS S, TO WA NG UP PA AGE, DRC	
	NB : ROUTE TO PER DAY.	BE OPERATED STRICTLY IN ACCORDANCE WITH AGREEME	ENT WITH	I MPUMALANGA TAXI ASSOCIATION – LIMITED TO 37 VEHICLES
12.4		0049690 - 4. PINETOWN TO SPRINGFIELD PARK.		
	FROM HILL STR PROCEED ALO	REET TAXI RANK INTO HILL STREET, INTO ANDERSON ROAD	<b>VICE ROA</b>	NTO OLD MAIN ROAD (M31) LEFT INTO ST. JOHNS AVENUE (M19), ID, RIGHT INANDA ROAD (M21) AND PROCEED TO SPRINGFIELD N ALONG THE SAME ROUTE TO PINETOWN IN REVERSE.
	NB: NO RANKIN	G IS PERMITTED IN SPRINGFIELD AND PASSENGERS MAY (	ONLY BE	PICKED UP AND OR SET AT DESIGNATED TAXI STOPS.

	transport           Department:           Transport           Province of KwaZulu-Natal	GAZETTE LGKZNG23-2019-SEP REGION: ALL		
12.5	2.5 2206RK2206SA00049693 - PINETOWN TO PHOENIX FROM PINETOWN HILL STREET TAXI RANK TURN RIGHT INTO HILL STREET, JOINING ANDERSON ROAD, RIGHT INTO OLD MAIN ROAD PICKING UP			
	PASSENGERS, TURN LEFT AT ST. JOHNS AVENUE (M19), TURN LEFT INTO N2, INTO THE M41 OFF-RAMP INTO PHOENIX HIGHWAY AND PROCEED TO HILL STREET TAXI RANK IN REVERSE.			
12.6	2206RK2209WC00049689 - PINETOWN TO ISIPINGO FROM PINETOWN HILL STREET TAXI RANK SAME AS UMLAZI NMR UP TO N2, LEFT EXIT 154 LEFT INTO GRIMSBY ROAD, PASS CLAIRWOOD HOSPITAL TAXI STOP, DROPPING PASSENGERS-TAKE RIGHT INTO M30/SOUTH COAST ROAD, LEFT INTO PRINCE MCWAYIZENI DRIVE, LEFT INTO OLD SOUTH COAST ROAD, LEFT INTO R102 DROPPING PASSENGERS, BECOMING JEFFELS ROAD, LEFT ALONG JEFFELS ROAD, RIGHT INTO OLD MAIN ROAD AND RANK AT THE INTERSECTION OF OLD MAIN ROAD AND PARDY ROAD, RETURN TRIP: RETURN TO M35/OLD MAIN ROAD, TURN RIGHT INTO R102 AND LEFT INTO N2 AND TAKE LEFT TO N3 TAKE LEFT INTO M13, TAKE LEFT EDEN ROAD, RIGHT M5/ STAPLETON ROAD, LEFT M31/OLD MAIN ROAD, TURN RIGHT INTO ESCOMBE ROAD, DROPPING PASSENGERS AT FRAME TAXI STOP, TURN LEFT TAKE SHEPSTONE ROAD, TURN RIGHT INTO CROMPTON STREET DROPPING PASSENGERS –TURN RIGHT INTO OLD MAIN ROAD, LEFT ANDERSON ROAD, LEFT STANFIELD LANE, RIGHT HILL STREET TAXI RANK.			
12.7	KZN601NS116732 - PINETOWN TO WESTMEAD INDUSTRIAL AREA. ROUTE 4: FROM PINETOWN HILL STREET TAXI RANK RIGHT TO ANDERSON ROAD LEFT TO OLD MAIN ROAD RIGHT TO GILLITS ROAD PROCEEDING AND SETTING DOWN PASSENGERS ON THE INDUSTRIES PROCEED TO MOTALA FARM WHICH IS SITUATED ALONG FACTORIES PICK UP AND SET DOWN PASSENGERS DOWN TO ALEXANDER ROAD TO EDGEWOOD COLLEGE RETURN TO OLD MAIN ROAD RIGHT TO ANDERSON ROAD LEFT TO STANFIELD LANE TO PINETOWN HILL STREET TAXI RANK.			
12.8	KZN601NS116781 - PINETOWN TO WESTVILLE PRISON FROM PINETOWN HILL STREET TAXI RANK RIGHT TO ANDERSON ROAD, LEFT TO OLD MAIN ROAD, RIGHT TO STAPLETON ROAD, LEFT TO M13, INTO N3, OFF RAMP TO AND TURN RIGHT TO SPINE ROAD, RIGHT TO ACCESS ROAD, TO WESTVILLE PRISON AND RETURN ON THE SAME ROUTE TO PINETOWN HILL STREET TAXI RANK.			

		<b>transport</b> Department: Transport Province of KwaZulu-Natal		GAZETTE LGKZNG23-2019-SEP REGION: ALL
1)	Application Nu	mber: APP0115582	2)	Gazette Number: LGKZNG23-2019-SEP
3)	Applicant: MN I ID NO. 5801105	МАКНЕТНА	4)	Applicant Address: N470 UMLAZI T/SHIP UMLAZI KWAZULU NATAL 4031
5)	Existing Licence ID NO. NOT API	e Holder: NOT APPLICABLE PLICABLE	6)	Existing Licence Holder Address: NOT APPLICABLE
7)	Type of applica	tion: NEW OPERATING LICENCE	8)	Operating Licence Number: NOTAVAILABLE
9)	Vehicle Type: N	IINIBUS	10)	1 X 15 (SEATED) + 0 (STANDING)
11)	Region: DURBA	AN WEST		
12.1	2206RK21004R0	00049630 - PINETOWN TO DURBAN		
	ROAD ALONG E BECOMES SAR STREET, RIGHT	BARTLETT ROAD, STAPPLETON ROAD, ENTABENI ROAD AND NIA ROAD INTO UMBILO (R102), RIGHT INTO BEREA ROAD, I	) CARVEI NTO LAN T INTO A	STREET, RIGHT INTO CROMPTON STREET, LEFT INTO UNDERWOOL LL ROAD TO MAIN ROAD (M5) AND PROCEED ALONG M5 WHICH CERS ROAD, LEFT INTO WARWICK AVENUE, RIGHT INTO ALICE LIWAL STREET, LEFT INTO ORDNANCE ROAD, INTO LEOPOLD
	RETURN.			
	SWALES DRIVE ROAD, UNDERV	), RIGHT INTO SARNIA ROAD (M5) TO ROSSBURGH TAXI RA	NK 95 ÁN	OUTHERN FREEWAY, TAKE OFF RAMP RIGHT INTO M7 (EDWIN D RETURN ALONG SARNIA ROAD (M5) WHICH BECOMES MAIN ET, RIGHT INTO HILL STREET, LEFT INTO LINK ROAD AND PROCEED
	ALTERNATIVE.			
		IK 95 IN MARKET ROAD FOLLOW THE SAME ROUTE AS IN 1. I INTO AND ALONG STELLA ROAD UNTIL ITS JUNCTION WITH		THE INTERSECTION BETWEEN SARNIA AND STELLA ROAD THEN A ROAD AND PROCEED TO LINK ROAD TAXI RANK AS IN 1.1.
12.2	2206RK21004R0	00049691 - PINETOWN TO DURBAN.		
	AND PROCEED AND TURN LEF ROAD AND PRO RETURN TO N3	TO JOIN N3 TO DURBAN. UPON ENTERING DURBAN PROCE T OFF THE N3 AT TOLLGATE TO DROP OFF ONLY. RETURN ( DCEED TO RANK 122 TO DROP OFF AND PICK UP PASSENGE	ED LEFT ONTO N3 ERS. S HIGHW	FT INTO OLD MAIN ROAD (M31) AN PROCEED TO JOIN INTO M13 TO BRICK FIELD ROAD TO DROP OFF ONLY AND RETURN INTO N3 AND PROCEED TO OLD DUTCH ROAD, TURN RIGHT INTO MARKET YAY AND PROCEED ALONG M13 INTO OLD MAIN ROAD (M31)AND FREET.
	ALTERNATIVE 1	l.		
	BECOMING JAN	TOWN TAXI RANK, INTO HILL STREET, INTO ANDERSON RO I SMUTS HIGHWAY, LEFT INTO BEREA ROAD NORTH AND PI LONG THE SAME ROUTE IN REVERSE.	AD, RIGH ROCEED	IT INTO OLD MAIN ROAD (M31) AND PROCEED ALONG (M31 TO M13 TO OLD DUTCH ROAD, RIGHT INTO MARKET ROAD TO RANK 122
12.3	2206RK22065PC	00049688 - PINETOWN TO HAMMERSDALE		
	MAIN RD, RIGH EMBERTON TA TO CLIFFDALE WALLERS GAR PASSENGERS-I TO UNIT 3 (C) T	T INTO M13 PROCEED TO KLOOF TAXI STOP-DROPPING -TU XI STOP DROPPING AND PICKING UP PASSENGERS -TO PC TAXI STOP DROPPING AND PICKING UP PASSENGERS -ON AGE TAXI STOP DROPPING AND PICKING UP PASSENGERS- CROSS THE BRIDGE TOWARDS MPUMALANGA T/SHIP TURN	o Gillits DLO Pon' The N3 A Hammaf I Left TC 4(D) Taxi	) UNIT 6(H) TAXI STOP DROPPING AND PICKING UP PASSENGERS- STOP DROPPING AND PICKING UP PASSENGERS-UNIT 1 (A), BACK
	NB : ROUTE TO PER DAY.	BE OPERATED STRICTLY IN ACCORDANCE WITH AGREEME	ENT WITH	I MPUMALANGA TAXI ASSOCIATION – LIMITED TO 37 VEHICLES
	1.2 PINETOWN	TAXI RANK TO HAMMARSDALE INDUSTRIAL AREA.		
	RIGHT INTO M1 DROPPING AND PASSENGERS- INTERCHANGE LEFT TOWARDS DROPPING AND	3 PASS KLOOF, DROOPING AND PICKING UP PASSENGERS. PICKING UP PASSENGERS, TO EMBERTON DROPPING ANN JOINING N3 CLIFFDALE TAXI STOP DROPPING AND PICKING LEFT INTO P385 DROPPING AND PICKING UP PASSENGER:	, TO MAY D PICKIN G UP PAS S, TO WA NG UP P/ AGE, DRC	
	NB : ROUTE TO PER DAY.	BE OPERATED STRICTLY IN ACCORDANCE WITH AGREEME	ENT WITH	I MPUMALANGA TAXI ASSOCIATION – LIMITED TO 37 VEHICLES
12.4		0049690 - 4. PINETOWN TO SPRINGFIELD PARK.		
	FROM HILL STF PROCEED ALO	REET TAXI RANK INTO HILL STREET, INTO ANDERSON ROAD	<b>VICE ROA</b>	NTO OLD MAIN ROAD (M31) LEFT INTO ST. JOHNS AVENUE (M19), ND, RIGHT INANDA ROAD (M21) AND PROCEED TO SPRINGFIELD N ALONG THE SAME ROUTE TO PINETOWN IN REVERSE.
	NB: NO RANKIN	G IS PERMITTED IN SPRINGFIELD AND PASSENGERS MAY (	ONLY BE	PICKED UP AND OR SET AT DESIGNATED TAXI STOPS.

	transport           Department:           Transport           Province of KwaZulu-Natal	GAZETTE LGKZNG23-2019-SEP REGION: ALL		
12.5	2.5 2206RK2206SA00049693 - PINETOWN TO PHOENIX FROM PINETOWN HILL STREET TAXI RANK TURN RIGHT INTO HILL STREET, JOINING ANDERSON ROAD, RIGHT INTO OLD MAIN ROAD PICKING UP			
	PASSENGERS, TURN LEFT AT ST. JOHNS AVENUE (M19), TURN LEFT INTO N2, INTO THE M41 OFF-RAMP INTO PHOENIX HIGHWAY AND PROCEED TO HILL STREET TAXI RANK IN REVERSE.			
12.6	2206RK2209WC00049689 - PINETOWN TO ISIPINGO FROM PINETOWN HILL STREET TAXI RANK SAME AS UMLAZI NMR UP TO N2, LEFT EXIT 154 LEFT INTO GRIMSBY ROAD, PASS CLAIRWOOD HOSPITAL TAXI STOP, DROPPING PASSENGERS-TAKE RIGHT INTO M30/SOUTH COAST ROAD, LEFT INTO PRINCE MCWAYIZENI DRIVE, LEFT INTO OLD SOUTH COAST ROAD, LEFT INTO R102 DROPPING PASSENGERS, BECOMING JEFFELS ROAD, LEFT ALONG JEFFELS ROAD, RIGHT INTO OLD MAIN ROAD AND RANK AT THE INTERSECTION OF OLD MAIN ROAD AND PARDY ROAD, RETURN TRIP: RETURN TO M35/OLD MAIN ROAD, TURN RIGHT INTO R102 AND LEFT INTO N2 AND TAKE LEFT TO N3 TAKE LEFT INTO M13, TAKE LEFT EDEN ROAD, RIGHT M5/ STAPLETON ROAD, LEFT M31/OLD MAIN ROAD, TURN RIGHT INTO ESCOMBE ROAD, DROPPING PASSENGERS AT FRAME TAXI STOP, TURN LEFT TAKE SHEPSTONE ROAD, TURN RIGHT INTO CROMPTON STREET DROPPING PASSENGERS –TURN RIGHT INTO OLD MAIN ROAD, LEFT ANDERSON ROAD, LEFT STANFIELD LANE, RIGHT HILL STREET TAXI RANK.			
12.7	KZN601NS116732 - PINETOWN TO WESTMEAD INDUSTRIAL AREA. ROUTE 4: FROM PINETOWN HILL STREET TAXI RANK RIGHT TO ANDERSON ROAD LEFT TO OLD MAIN ROAD RIGHT TO GILLITS ROAD PROCEEDING AND SETTING DOWN PASSENGERS ON THE INDUSTRIES PROCEED TO MOTALA FARM WHICH IS SITUATED ALONG FACTORIES PICK UP AND SET DOWN PASSENGERS DOWN TO ALEXANDER ROAD TO EDGEWOOD COLLEGE RETURN TO OLD MAIN ROAD RIGHT TO ANDERSON ROAD LEFT TO STANFIELD LANE TO PINETOWN HILL STREET TAXI RANK.			
12.8	KZN601NS116781 - PINETOWN TO WESTVILLE PRISON FROM PINETOWN HILL STREET TAXI RANK RIGHT TO ANDERSON ROAD, LEFT TO OLD MAIN ROAD, RIGHT TO STAPLETON ROAD, LEFT TO M13, INTO N3, OFF RAMP TO AND TURN RIGHT TO SPINE ROAD, RIGHT TO ACCESS ROAD, TO WESTVILLE PRISON AND RETURN ON THE SAME ROUTE TO PINETOWN HILL STREET TAXI RANK.			

Printed by and obtainable from the Government Printer, Bosman Street, Private Bag X85, Pretoria, 0001. Contact Centre Tel: 012-748 6200. eMail: info.egazette@gpw.gov.za Publications: Tel: (012) 748 6053, 748 6061, 748 6065