

KwaZulu-Natal Province KwaZulu-Natal Provinsie

ISIFUNDAZWE SAKWAZULU-NATALI

## Provincial Gazette • Provinsiale Koerant • Igazethi Yesifundazwe


(Registered at the post office as a newspaper) • (As 'n nuusblad by die poskantoor geregistreer) (Irejistiwee njengephephandaba eposihhovisi)

## PIETERMARITZBURG

Vol. 14

6 FEBRUARY 2020 6 FEBRUARIE 2020 6 KUNHLOLANJA 2020 No. 2163

PART1 OF 2



## IMPORTANT NOTICE OF OFFICE RELOCATION



government printing Department: Government Printing Works REPUBLIC OF SOUTH AFRICA

Private Bag X85, PRETORIA, 0001 149 Bosman Street, PRETORIA Tel: 012 748 6197, Website: www.gpwonline.co.za

# URGENT NOTICE TO OUR VALUED CUSTOMERS: PUBLICATIONS OFFICE'S RELOCATION HAS BEEN TEMPORARILY SUSPENDED.

Please be advised that the GPW Publications office will no longer move to 88 Visagie Street as indicated in the previous notices.

The move has been suspended due to the fact that the new building in 88 Visagie Street is not ready for occupation yet.

We will later on issue another notice informing you of the new date of relocation.

We are doing everything possible to ensure that our service to you is not disrupted.

As things stand, we will continue providing you with our normal service from the current location at 196 Paul Kruger Street, Masada building.

Customers who seek further information and or have any questions or concerns are free to contact us through telephone 012 748 6066 or email Ms Maureen Toka at <u>Maureen.Toka@gpw.gov.za</u> or cell phone at 082 859 4910.

Please note that you will still be able to download gazettes free of charge from our website <u>www.gpwonline.co.za</u>.

We apologies for any inconvenience this might have caused.

Issued by GPW Communications

## **IMPORTANT NOTICE:**

THE GOVERNMENT PRINTING WORKS WILL NOT BE HELD RESPONSIBLE FOR ANY ERRORS THAT MIGHT OCCUR DUE TO THE SUBMISSION OF INCOMPLETE / INCORRECT / ILLEGIBLE COPY.

NO FUTURE QUERIES WILL BE HANDLED IN CONNECTION WITH THE ABOVE.

#### CONTENTS

		Gazette	Page			
		No.	No.			
	<b>PROVINCIAL NOTICES • PROVINSIALE KENNISGEWINGS</b>					
15 4	KZN Department of Transport: KZN Learner Transport Policy: 2020 Road Carrier Permits: KwaZulu-Natal	2163 2163	14 43			
MUNICIPAL NOTICES • MUNISIPALE KENNISGEWINGS						
2	Municipal Property Rates Act (6/2004): Umdoni Municipality: Public notice to all property owners calling for inspection of new supplementary roll 3 and lodging of objections	2163	244			



**HIGH ALERT: SCAM WARNING!!!** 

### TO ALL SUPPLIERS AND SERVICE PROVIDERS OF THE GOVERNMENT PRINTING WORKS

It has come to the attention of the GOVERNMENT PRINTING WORKS that there are certain unscrupulous companies and individuals who are defrauding unsuspecting businesses disguised as representatives of the Government Printing Works (GPW).

The scam involves the fraudsters using the letterhead of *GPW* to send out fake tender bids to companies and requests to supply equipment and goods.

Although the contact person's name on the letter may be of an existing official, the contact details on the letter are not the same as the *Government Printing Works*'. When searching on the Internet for the address of the company that has sent the fake tender document, the address does not exist.

The banking details are in a private name and not company name. Government will never ask you to deposit any funds for any business transaction. *GPW* has alerted the relevant law enforcement authorities to investigate this scam to protect legitimate businesses as well as the name of the organisation.

Example of e-mails these fraudsters are using:

#### PROCUREMENT@GPW-GOV.ORG

Should you suspect that you are a victim of a scam, you must urgently contact the police and inform the *GPW*.

GPW has an official email with the domain as @gpw.gov.za

Government e-mails DO NOT have org in their e-mail addresses. All of these fraudsters also use the same or very similar telephone numbers. Although such number with an area code 012 looks like a landline, it is not fixed to any property.

*GPW* will never send you an e-mail asking you to supply equipment and goods without a purchase/order number. *GPW* does not procure goods for another level of Government. The organisation will not be liable for actions that result in companies or individuals being resultant victims of such a scam.

*Government Printing Works* gives businesses the opportunity to supply goods and services through RFQ / Tendering process. In order to be eligible to bid to provide goods and services, suppliers must be registered on the National Treasury's Central Supplier Database (CSD). To be registered, they must meet all current legislative requirements (e.g. have a valid tax clearance certificate and be in good standing with the South African Revenue Services - SARS).

The tender process is managed through the Supply Chain Management (SCM) system of the department. SCM is highly regulated to minimise the risk of fraud, and to meet objectives which include value for money, open and effective competition, equitability, accountability, fair dealing, transparency and an ethical approach. Relevant legislation, regulations, policies, guidelines and instructions can be found on the tender's website.

#### **Fake Tenders**

National Treasury's CSD has launched the Government Order Scam campaign to combat fraudulent requests for quotes (RFQs). Such fraudulent requests have resulted in innocent companies losing money. We work hard at preventing and fighting fraud, but criminal activity is always a risk.

#### How tender scams work

There are many types of tender scams. Here are some of the more frequent scenarios:

Fraudsters use what appears to be government department stationery with fictitious logos and contact details to send a fake RFQ to a company to invite it to urgently supply goods. Shortly after the company has submitted its quote, it receives notification that it has won the tender. The company delivers the goods to someone who poses as an official or at a fake site. The Department has no idea of this transaction made in its name. The company is then never paid and suffers a loss.

#### OR

Fraudsters use what appears to be government department stationery with fictitious logos and contact details to send a fake RFQ to Company A to invite it to urgently supply goods. Typically, the tender specification is so unique that only Company B (a fictitious company created by the fraudster) can supply the goods in question.

Shortly after Company A has submitted its quote it receives notification that it has won the tender. Company A orders the goods and pays a deposit to the fictitious Company B. Once Company B receives the money, it disappears. Company A's money is stolen in the process.

Protect yourself from being scammed

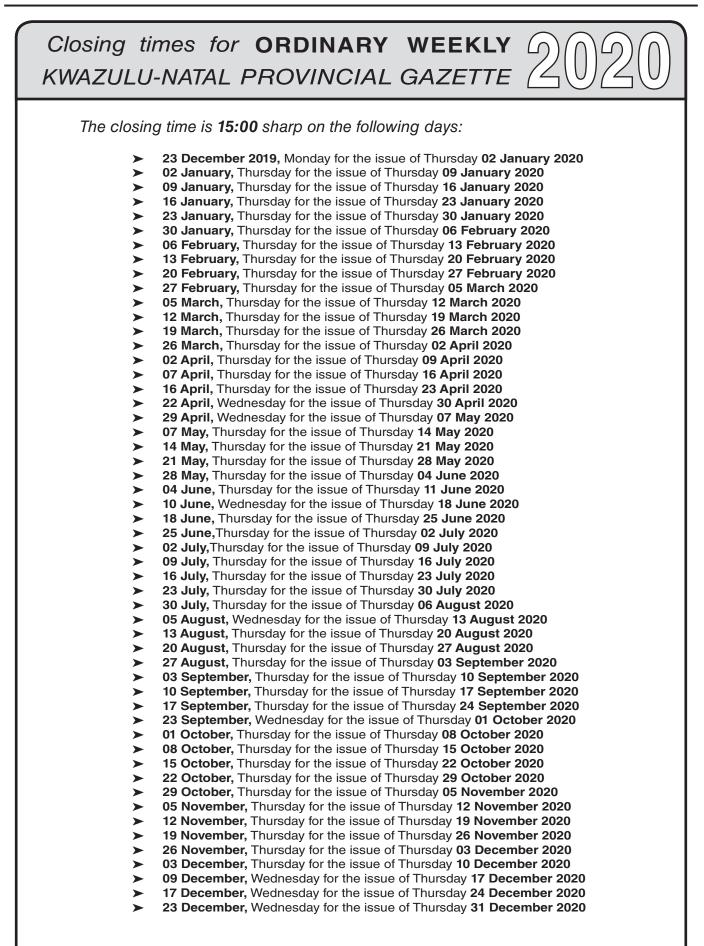
- If you are registered on the supplier databases and you receive a request to tender or quote that seems to be from a government department, contact the department to confirm that the request is legitimate. Do not use the contact details on the tender document as these might be fraudulent.
- Compare tender details with those that appear in the Tender Bulletin, available online at <u>www.gpwonline.co.za</u>
- Make sure you familiarise yourself with how government procures goods and services. Visit the tender website for more information on how to tender.
- If you are uncomfortable about the request received, consider visiting the government department and/or the place of delivery and/or the service provider from whom you will be sourcing the goods.
- In the unlikely event that you are asked for a deposit to make a bid, contact the SCM unit of the department in question to ask whether this is in fact correct.

Any incidents of corruption, fraud, theft and misuse of government property in the *Government Printing Works* can be reported to:

Supply Chain Management: Ms. Anna Marie Du Toit, Tel. (012) 748 6292. Email: <u>Annamarie.DuToit@gpw.gov.za</u>

Marketing and Stakeholder Relations: Ms Bonakele Mbhele, at Tel. (012) 748 6193. Email: Bonakele.Mbhele@gpw.gov.za

Security Services: Mr Daniel Legoabe, at tel. (012) 748 6176. Email: Daniel.Legoabe@gpw.gov.za



## **LIST OF TARIFF RATES** FOR PUBLICATION OF NOTICES

## **COMMENCEMENT: 1 APRIL 2018**

### NATIONAL AND PROVINCIAL

Notice sizes for National, Provincial & Tender gazettes 1/4, 2/4, 3/4, 4/4 per page. Notices submitted will be charged at R1008.80 per full page, pro-rated based on the above categories.

Pricing for National, Provincial - Variable Priced Notices				
Notice Type	Page Space	New Price (R)		
Ordinary National, Provincial	1/4 - Quarter Page	252.20		
Ordinary National, Provincial	2/4 - Half Page	504.40		
Ordinary National, Provincial	3/4 - Three Quarter Page	756.60		
Ordinary National, Provincial	4/4 - Full Page	1008.80		

### **EXTRA-ORDINARY**

All Extra-ordinary National and Provincial gazette notices are non-standard notices and attract a variable price based on the number of pages submitted.

The pricing structure for National and Provincial notices which are submitted as **Extra ordinary submissions** will be charged at R3026.32 per page.

The **Government Printing Works** (**GPW**) has established rules for submitting notices in line with its electronic notice processing system, which requires the use of electronic *Adobe* Forms. Please ensure that you adhere to these guidelines when completing and submitting your notice submission.

#### **CLOSING TIMES FOR ACCEPTANCE OF NOTICES**

- 1. The *Government Gazette* and *Government Tender Bulletin* are weekly publications that are published on Fridays and the closing time for the acceptance of notices is strictly applied according to the scheduled time for each gazette.
- 2. Please refer to the Submission Notice Deadline schedule in the table below. This schedule is also published online on the Government Printing works website <u>www.gpwonline.co.za</u>

All re-submissions will be subject to the standard cut-off times. All notices received after the closing time will be rejected.

Government Gazette Type	Publication Frequency	Publication Date	Submission Deadline	Cancellations Deadline
National Gazette	Weekly	Friday	Friday 15h00 for next Friday	Tuesday, 15h00 - 3 working days prior to publication
Regulation Gazette	Weekly	Friday	Friday 15h00 for next Friday	Tuesday, 15h00 - 3 working days prior to publication
Petrol Price Gazette	Monthly	Tuesday before 1st Wednesday of the month	One day before publication	1 working day prior to publication
Road Carrier Permits	Weekly	Friday	Thursday 15h00 for next Friday	3 working days prior to publication
Unclaimed Monies (Justice, Labour or Lawyers)	January / September 2 per year	Last Friday	One week before publication	3 working days prior to publication
Parliament (Acts, White Paper, Green Paper)	As required	Any day of the week	None	3 working days prior to publication
Manuals	Bi- Monthly	2nd and last Thursday of the month	One week before publication	3 working days prior to publication
State of Budget (National Treasury)	Monthly	30th or last Friday of the month	One week before publication	3 working days prior to publication
Extraordinary Gazettes	As required	Any day of the week	Before 10h00 on publication date	Before 10h00 on publication date
Legal Gazettes A, B and C	Weekly	Friday	One week before publication	Tuesday, 15h00 - 3 working days prior to publication
Tender Bulletin	Weekly	Friday	Friday 15h00 for next Friday	Tuesday, 15h00 - 3 working days prior to publication
Gauteng	Weekly	Wednesday	Two weeks before publication	3 days <b>after</b> submission deadline
Eastern Cape	Weekly	Monday	One week before publication	3 working days prior to publication
Northern Cape	Weekly	Monday	One week before publication	3 working days prior to publication
North West	Weekly	Tuesday	One week before publication	3 working days prior to publication
KwaZulu-Natal	Weekly	Thursday	One week before publication	3 working days prior to publication
Limpopo	Weekly	Friday	One week before publication	3 working days prior to publication
Mpumalanga	Weekly	Friday	One week before publication	3 working days prior to publication

Government Gazette Type	Publication Frequency	Publication Date	Submission Deadline	Cancellations Deadline
Gauteng Liquor License Gazette	Monthly	Wednesday before the First Friday of the month	Two weeks before publication	3 working days <b>after</b> submission deadline
Northern Cape Liquor License Gazette	Monthly	First Friday of the month	Two weeks before publication	3 working days <b>after</b> submission deadline
National Liquor License Gazette	Monthly	First Friday of the month	Two weeks before publication	3 working days <b>after</b> submission deadline
Mpumalanga Liquor License Gazette	Bi-Monthly	Second & Fourth Friday	One week before publication	3 working days prior to publication

### EXTRAORDINARY GAZETTES

3. *Extraordinary Gazettes* can have only one publication date. If multiple publications of an *Extraordinary Gazette* are required, a separate Z95/Z95Prov *Adobe* Forms for each publication date must be submitted.

#### NOTICE SUBMISSION PROCESS

- 4. Download the latest *Adobe* form, for the relevant notice to be placed, from the **Government Printing Works** website <u>www.gpwonline.co.za</u>.
- 5. The *Adobe* form needs to be completed electronically using *Adobe Acrobat / Acrobat Reader*. Only electronically completed *Adobe* forms will be accepted. No printed, handwritten and/or scanned *Adobe* forms will be accepted.
- 6. The completed electronic *Adobe* form has to be submitted via email to <u>submit.egazette@gpw.gov.za</u>. The form needs to be submitted in its original electronic *Adobe* format to enable the system to extract the completed information from the form for placement in the publication.
- 7. Every notice submitted **must** be accompanied by an official **GPW** quotation. This must be obtained from the *eGazette* Contact Centre.
- 8. Each notice submission should be sent as a single email. The email **must** contain **all documentation relating to a particular notice submission**.
  - 8.1. Each of the following documents must be attached to the email as a separate attachment:
    - 8.1.1. An electronically completed *Adobe* form, specific to the type of notice that is to be placed.
      - 8.1.1.1. For National *Government Gazette* or *Provincial Gazette* notices, the notices must be accompanied by an electronic Z95 or Z95Prov *Adobe* form
      - 8.1.1.2. The notice content (body copy) **MUST** be a separate attachment.
    - 8.1.2. A copy of the official **Government Printing Works** quotation you received for your notice. (*Please see Quotation section below for further details*)
    - 8.1.3. A valid and legible Proof of Payment / Purchase Order: **Government Printing Works** account customer must include a copy of their Purchase Order. **Non-Government Printing Works** account customer needs to submit the proof of payment for the notice
    - 8.1.4. Where separate notice content is applicable (Z95, Z95 Prov and TForm 3, it should **also** be attached as a separate attachment. (*Please see the Copy Section below, for the specifications*).
    - 8.1.5. Any additional notice information if applicable.

- 9. The electronic *Adobe* form will be taken as the primary source for the notice information to be published. Instructions that are on the email body or covering letter that contradicts the notice form content will not be considered. The information submitted on the electronic *Adobe* form will be published as-is.
- 10. To avoid duplicated publication of the same notice and double billing, Please submit your notice **ONLY ONCE.**
- 11. Notices brought to **GPW** by "walk-in" customers on electronic media can only be submitted in *Adobe* electronic form format. All "walk-in" customers with notices that are not on electronic *Adobe* forms will be routed to the Contact Centre where they will be assisted to complete the forms in the required format.
- 12. Should a customer submit a bulk submission of hard copy notices delivered by a messenger on behalf of any organisation e.g. newspaper publisher, the messenger will be referred back to the sender as the submission does not adhere to the submission rules.

#### QUOTATIONS

- 13. Quotations are valid until the next tariff change.
  - 13.1. Take note: GPW's annual tariff increase takes place on 1 April therefore any quotations issued, accepted and submitted for publication up to 31 March will keep the old tariff. For notices to be published from 1 April, a quotation must be obtained from GPW with the new tariffs. Where a tariff increase is implemented during the year, GPW endeavours to provide customers with 30 days' notice of such changes.
- 14. Each quotation has a unique number.
- 15. Form Content notices must be emailed to the eGazette Contact Centre for a quotation.
  - 15.1. The *Adobe* form supplied is uploaded by the Contact Centre Agent and the system automatically calculates the cost of your notice based on the layout/format of the content supplied.
  - 15.2. It is critical that these *Adobe* Forms are completed correctly and adhere to the guidelines as stipulated by **GPW**.

#### 16. APPLICABLE ONLY TO GPW ACCOUNT HOLDERS:

- 16.1. GPW Account Customers must provide a valid GPW account number to obtain a quotation.
- 16.2. Accounts for **GPW** account customers **must** be active with sufficient credit to transact with **GPW** to submit notices.
  - 16.2.1. If you are unsure about or need to resolve the status of your account, please contact the GPW Finance Department prior to submitting your notices. (If the account status is not resolved prior to submission of your notice, the notice will be failed during the process).

#### 17. APPLICABLE ONLY TO CASH CUSTOMERS:

- 17.1. Cash customers doing **bulk payments** must use a **single email address** in order to use the **same proof of payment** for submitting multiple notices.
- 18. The responsibility lies with you, the customer, to ensure that the payment made for your notice(s) to be published is sufficient to cover the cost of the notice(s).
- 19. Each quotation will be associated with one proof of payment / purchase order / cash receipt.

19.1. This means that the quotation number can only be used once to make a payment.

#### COPY (SEPARATE NOTICE CONTENT DOCUMENT)

- 20. Where the copy is part of a separate attachment document for Z95, Z95Prov and TForm03
  - 20.1. Copy of notices must be supplied in a separate document and may not constitute part of any covering letter, purchase order, proof of payment or other attached documents.

The content document should contain only one notice. (You may include the different translations of the same notice in the same document).

20.2. The notice should be set on an A4 page, with margins and fonts set as follows:

Page size = A4 Portrait with page margins: Top = 40mm, LH/RH = 16mm, Bottom = 40mm; Use font size: Arial or Helvetica 10pt with 11pt line spacing;

Page size = A4 Landscape with page margins: Top = 16mm, LH/RH = 40mm, Bottom = 16mm; Use font size: Arial or Helvetica 10pt with 11pt line spacing;

#### CANCELLATIONS

- 21. Cancellation of notice submissions are accepted by GPW according to the deadlines stated in the table above in point 2. Non-compliance to these deadlines will result in your request being failed. Please pay special attention to the different deadlines for each gazette. Please note that any notices cancelled after the cancellation deadline will be published and charged at full cost.
- 22. Requests for cancellation must be sent by the original sender of the notice and must accompanied by the relevant notice reference number (N-) in the email body.

#### **A**MENDMENTS TO NOTICES

23. With effect from 01 October 2015, **GPW** will not longer accept amendments to notices. The cancellation process will need to be followed according to the deadline and a new notice submitted thereafter for the next available publication date.

#### REJECTIONS

- 24. All notices not meeting the submission rules will be rejected to the customer to be corrected and resubmitted. Assistance will be available through the Contact Centre should help be required when completing the forms. (012-748 6200 or email info.egazette@gpw.gov.za). Reasons for rejections include the following:
  - 24.1. Incorrectly completed forms and notices submitted in the wrong format, will be rejected.
  - 24.2. Any notice submissions not on the correct Adobe electronic form, will be rejected.
  - 24.3. Any notice submissions not accompanied by the proof of payment / purchase order will be rejected and the notice will not be processed.
  - 24.4. Any submissions or re-submissions that miss the submission cut-off times will be rejected to the customer. The Notice needs to be re-submitted with a new publication date.

#### **APPROVAL OF NOTICES**

- 25. Any notices other than legal notices are subject to the approval of the Government Printer, who may refuse acceptance or further publication of any notice.
- 26. No amendments will be accepted in respect to separate notice content that was sent with a Z95 or Z95Prov notice submissions. The copy of notice in layout format (previously known as proof-out) is only provided where requested, for Advertiser to see the notice in final Gazette layout. Should they find that the information submitted was incorrect, they should request for a notice cancellation and resubmit the corrected notice, subject to standard submission deadlines. The cancellation is also subject to the stages in the publishing process, i.e. If cancellation is received when production (printing process) has commenced, then the notice cannot be cancelled.

#### **GOVERNMENT PRINTER INDEMNIFIED AGAINST LIABILITY**

- 27. The Government Printer will assume no liability in respect of-
  - 27.1. any delay in the publication of a notice or publication of such notice on any date other than that stipulated by the advertiser;
  - 27.2. erroneous classification of a notice, or the placement of such notice in any section or under any heading other than the section or heading stipulated by the advertiser;
  - 27.3. any editing, revision, omission, typographical errors or errors resulting from faint or indistinct copy.

#### LIABILITY OF ADVERTISER

28. Advertisers will be held liable for any compensation and costs arising from any action which may be instituted against the Government Printer in consequence of the publication of any notice.

#### **C**USTOMER INQUIRIES

Many of our customers request immediate feedback/confirmation of notice placement in the gazette from our Contact Centre once they have submitted their notice – While **GPW** deems it one of their highest priorities and responsibilities to provide customers with this requested feedback and the best service at all times, we are only able to do so once we have started processing your notice submission.

**GPW** has a 2-working day turnaround time for processing notices received according to the business rules and deadline submissions.

Please keep this in mind when making inquiries about your notice submission at the Contact Centre.

- 29. Requests for information, quotations and inquiries must be sent to the Contact Centre ONLY.
- 30. Requests for Quotations (RFQs) should be received by the Contact Centre at least **2 working days** before the submission deadline for that specific publication.

#### **PAYMENT OF COST**

- 31. The Request for Quotation for placement of the notice should be sent to the Gazette Contact Centre as indicated above, prior to submission of notice for advertising.
- 32. Payment should then be made, or Purchase Order prepared based on the received quotation, prior to the submission of the notice for advertising as these documents i.e. proof of payment or Purchase order will be required as part of the notice submission, as indicated earlier.
- 33. Every proof of payment must have a valid **GPW** quotation number as a reference on the proof of payment document.
- 34. Where there is any doubt about the cost of publication of a notice, and in the case of copy, an enquiry, accompanied by the relevant copy, should be addressed to the Gazette Contact Centre, **Government Printing Works**, Private Bag X85, Pretoria, 0001 email: <u>info.egazette@gpw.gov.za</u> before publication.
- 35. Overpayment resulting from miscalculation on the part of the advertiser of the cost of publication of a notice will not be refunded, unless the advertiser furnishes adequate reasons why such miscalculation occurred. In the event of underpayments, the difference will be recovered from the advertiser, and future notice(s) will not be published until such time as the full cost of such publication has been duly paid in cash or electronic funds transfer into the **Government Printing Works** banking account.
- 36. In the event of a notice being cancelled, a refund will be made only if no cost regarding the placing of the notice has been incurred by the **Government Printing Works**.
- 37. The **Government Printing Works** reserves the right to levy an additional charge in cases where notices, the cost of which has been calculated in accordance with the List of Fixed Tariff Rates, are subsequently found to be excessively lengthy or to contain overmuch or complicated tabulation.

#### **PROOF OF PUBLICATION**

- 38. Copies of any of the *Government Gazette* or *Provincial Gazette* can be downloaded from the **Government Printing Works** website <u>www.gpwonline.co.za</u> free of charge, should a proof of publication be required.
- 39. Printed copies may be ordered from the Publications department at the ruling price. The **Government Printing Works** will assume no liability for any failure to post or for any delay in despatching of such *Government Gazette*(s)

#### **GOVERNMENT PRINTING WORKS CONTACT INFORMATION**

Physical Address:	Postal Address:	GPW Banking Details:
<b>Government Printing Works</b>	Private Bag X85	Bank: ABSA Bosman Street
149 Bosman Street	Pretoria	Account No.: 405 7114 016
Pretoria	0001	Branch Code: 632-005
For Gazette and Notice submissions: Gazette Submissions:		E-mail: submit.egazette@gpw.gov.za
For queries and quotations, contact: Gazette Contact Centre:		E-mail: info.egazette@gpw.gov.za
		Tel: 012-748 6200
Contact person for subscribers: Mrs M. Toka:		E-mail: subscriptions@gpw.gov.za
		Tel: 012-748-6066 / 6060 / 6058
		Fax: 012-323-9574

## PROVINCIAL NOTICES • PROVINSIALE KENNISGEWINGS

## **PROVINCIAL NOTICE 15 OF 2020**

## **KZN LEARNER TRANSPORT POLICY: 2020**

## TABLE OF CONTENTS

		<u>Page</u> <u>No.</u>
1.	Definitions	2
2.	Introduction	2
Sec	ction 1: Learners attending Public Schools	
3.	Specific Responsibilities of the KZN DOE	2
4.	Specific Responsibilities of the KZN DOT	4
5.	Variation of Contracts and Provision for Transport in cases of Emergency	6
6.	Payment Model	7
7.	Payment to Operators	7
8.	Replacement of Contracted Vehicles by Operators	8
9.	Route Variation	9
10.	Trip Exchange	10
Secti	on 2: Learners with special needs	
11.	Job Descriptions	10
12.	Emergency Evacuation Plan	14
13.	Transportation of Students in wheelchairs or other mobility assistive devices	16
14.	Framework	17
15.	Management Systems	20
16.	Logbooks	20
17.	Load on Vehicles	21
18.	Co-operation of Officials and Employees to promote efficiency in the operation of vehicles	21
19.	Roadworthiness of Vehicles	22
20.	Safe Driving	23
21.	Safe Custody of Vehicles	23
22.	Garaging and Parking of Vehicles	23
23.	Display of Registration Plates and Licence Discs on State Vehicles	. 24
Secti	ion 3: General	
24.	Programme Management Committee	24
25.	Monthly Operational Meetings	25
26.	Reporting	26
27.	Monitoring of Learner Transport by Schools and Districts	26
28.	Planning	27
29.	Co-operation with Civil Society	28

## 1. DEFINITIONS

In this Implementation Procedure, unless the context indicates otherwise the words and meanings assigned to them shall be the same as that set out in the KZN Learner Transport Policy: 2020.

## 2. INTRODUCTION

- 1. The National Policy requires implementing authorities and departments to *inter alia* manage and operate learner transport in the Provinces.
- In order to give effect to the KZN Learner Transport Policy the implementing authorities and departments have agreed on their respective roles and responsibilities which are set out in this document.
- As all learners requiring learner transport are currently not integrated into a single learner transport programme, the Implementation Procedure for learners attending public schools and public special schools are set out separately.

## Section 1: Learners attending Public Schools

## 3. <u>SPECIFIC RESPONSIBILITIES OF THE KZN DOE</u>

- 1. The KZN DOE shall-
  - (a) make such needs analysis as might reasonably be necessary for the provision of learner transport from time to time;
  - (b) identify learners who qualify for dedicated subsidised learner transport services including learners in public special schools;

- (c) keep and provide all records and relevant documents required by the KZN DOT to carry out its responsibilities under any learner transport programme;
- (d) keep a database of the following information for each school
  - i. names of learners;
  - ii. parents'/guardians' contact details;
  - iii. contract numbers;
  - iv. operator contact details;
  - v. number of learners;
  - vi. number of kilometres of route;
  - vii. vehicle registration numbers;
- (e) nominate representatives to attend the Programme Management Committee meetings or any other meetings relating to the learner transport programmes;
- (f) evaluate the impact of learner transport on teaching and learning;
- (g) monitor and evaluate programme performance at school, district and Provincial levels;
- (h) be responsible for the provision of learner transport for learners with disabilities;
- purchase suitable vehicles for the provision of transport for learners with disabilities;
- (j) determine the mode of transport and vehicle modifications suitable for the needs of learners with disabilities;
- (k) allocate and distribute modified and unmodified vehicles to public special schools;

- (I) hire suitable persons as drivers and attendants on the aforesaid vehicles;
- (m) regularly and whenever the need arises motivate to the Provincial Treasury additional funding for the various learner transport programmes;
- (n) provide and facilitate the necessary and relevant training for both drivers and attendants including, but not limited to those operating special equipment, managing student behaviour, providing basic first aid, firefighting, serving as seating specialists in positioning and securing adaptive and assistive devices for learners with disabilities;
- (o) monitoring the learner transport operations provided by the KZN DOT at the school level;
- (p) reporting any defects or concerns regarding the contracted services to the KZN DOT;
- (q) monitoring the conduct of both the learners and drivers whilst in transit;
- (r) ensuring the implementation of the code of conduct for both learners and drivers; and
- (s) preparation of reports on findings and making recommendations to the KZN DOT.

## 4. SPECIFIC RESPONSIBILITIES OF THE KZN DOT

1. The KZN DOT shall be responsible for-

- (a) service planning and designing of dedicated subsidised learner transport services based on data which shall include a priority list of qualifying learners as provided by the KZN DOE to be transported on their respective routes;
- (b) procurement of service providers who are in possession of valid operating licences;
- (c) ensuring that the provisions of paragraphs 5 to 10 hereunder are taken into account in its dealings with service providers;
- (d) budget control and administration in public ordinary schools;
- (e) adherence to budget;
- (f) regulating, monitoring and evaluating the programme in terms of the services provided;
- (g) providing the KZN DOE with monthly reports on the programme as and when required;
- (h) procuring vehicles in accordance with specifications received from the KZN DOE for learners with disabilities;
- (i) procuring and distributing non-motorised transport in collaboration with the KZN DOE;
- (j) the provision and monitoring of non-dedicated subsidised services to learners using main stream public transport services;
- (k) conducting technical inspections of vehicles;
- ensuring compliance by operators with operational and contractual obligations;

- (m) keeping updated operational statistics;
- (n) monitoring dedicated subsidized learner transport services including reviewing monitoring reports from contracted monitoring firms;
- (o) verification of the operated routes; and
- (p) monitoring of road conditions of operated routes.

## 5. VARIATION OF CONTRACTS AND PROVISION FOR TRANSPORT IN CASES OF EMERGENCY

- Where additional needs for transport are identified the KZN DOE will inform the KZN DOT of the proposed variation and provide an updated priority list of identified learners. Any proposed variation shall be supported by the Head: Education.
- 2. The KZN DOT will reassess the service provision in line with the revised prioritisation, having regard to the existing budget.
- 3. The KZN DOT will engage the operator to effect the service variation.
- 4. Variations with financial implications must follow the approval process as per the relevant SCM policies as well as Treasury instructions.
- 5. Where, as a result of an emergency, the KZN DOE is required to provide transport which is not covered by the existing contracts the Head: Education shall confirm that an emergency situation has arisen and he/she shall inform the Head: Transport.

6. The Head: KZN DOT shall take all reasonable measures to provide transport for the learners affected by the emergency for the duration of the emergency.

## 6. PAYMENT MODEL

- 1. The adopted payment model mutually agreed upon is a standardized rate per mode of transport plus standardized rate per kilometre multiplied by the number of school days.
- 2. The payment model may be amended by mutual consent of both Executive Authorities for future procurement processes.

## 7. PAYMENT TO OPERATORS

- The monitoring firm is required to compile payment certificates with all relevant documentation and submit to the KZN DOT in the first week of each month.
- 2. The KZN DOT: Public Transport Services shall verify the requisition for payment and submit the request to Supply Chain Management.
- 3. A complete payment certificate shall consist of the following documents-
  - (a) pro forma / fleet list;
  - (b) operational statistics / detailed invoice;
  - (c) valid operating licence;
  - (d) PDP for drivers;
  - (e) certificate of road worthiness disc;
  - (f) permits or receipt for proof of application;
  - (g) proof of liability insurance; and
  - (h) proof of insurance.

- In the absence of all the relevant documentation payments to operators may be refused.
- 5. Operators must communicate with the KZN DOT through the monitoring firm when it relates to payment certificates and the required attachments.
- Operators are required to attend monthly project meetings convened by the monitoring firm, the KZN DOE and KZN DOT and sign the attendance registers.

## 8. REPLACEMENT OF CONTRACTED VEHICLES BY OPERATORS

- Operators may use an alternative vehicle in case of a breakdown on condition that the alternative vehicle complies with safety standards as set out in all relevant National and Provincial Road Transport policies and legislation.
- Relief vehicles must meet all the required standards as expected of the contracted vehicle. The operator must immediately inform the monitoring firm so that arrangements for the monitoring of the replacement vehicle can be effected.
- Operators may, with the consent of the KZN DOT: Public Transport Services, change the contracted vehicle permanently under the following circumstances-
  - (a) the vehicle being written off;
  - (b) the number of learners has increased beyond the capacity of the current vehicle or decreased;
  - (c) the vehicle is no longer roadworthy; or
  - (d) the vehicle being stolen.

- Except where the number of learners has decreased, the capacity of the replacement vehicle must necessarily have the same or greater capacity as the contracted vehicle.
- 5. Where the request to change a contracted vehicle arises from a breakdown, the request for the replacement of the vehicle must be made to the monitoring firm on the same day.
- 6. Operators will not be paid for service rendered with an alternative vehicle which was not authorised by the monitoring firm.

### 9. ROUTE VARIATION

- The KZN DOT reserves the right to vary the contract with operators according to learner needs for transport. Variations of the service rendered by the operator shall be in writing. The written consent of the Head: Transport is mandatory before any variation is effected to-
  - (a) increase the number of trips on any route or routes;
  - (b) omit any route or add a new route;
  - (c) lengthen, shorten or alter an existing route;
  - (d) alter the number or location of authorised pick-up points, (provided this is done after consultation with the relevant local community, monitoring firm, and the operator);
  - (e) make alterations in connection with vehicle capacities; and
  - (f) increase or decrease the number of learners on any route or routes.

### 10. TRIP EXCHANGE

- A trip exchange is the variation of the existing contract by replacing an existing operator with another approved operator. A trip exchange will be allowed in circumstances where the operator-
  - (a) has withdrawn or has been withdrawn from the route;
  - (b) is replaced due to incapacity of the vehicle;
  - (c) is replaced due to breach of contract/conduct; or
  - (d) refuses to accept a route variation.
- For purposes of trip exchange, the KZN DOT, working closely with the monitoring firm, will identify a contracted operator to service the available route, indicating the rate, kilometres, number of learners, district and school(s).
- 3. An identified operator must submit all the necessary documents as proof that the vehicle can transport the number of learners.
- 4. The trip exchange letter must be approved by the Head: Transport.
- In effecting any trip exchange the KZN DOT shall do everything reasonably possible to ensure that learner transport is not interrupted.

## Section 2: Learners with special needs

## 11. JOB DESCRIPTIONS

### Drivers

 Drivers of vehicles for learners with special needs are employed either by the KZN DOE or the SGB.

10

- 2. No person shall be employed as a driver unless-
  - (a) he/she is in possession of the following minimum requirements
    - i. formal schooling up to and including grade 10;
    - ii. appropriate and valid driver's licence and PrDP;
    - iii. demonstrated aptitude or competence for assigned responsibilities; and
    - v. any other requirement that the KZN DOE, KZN DOT or school administration may consider appropriate;
  - (b) is of suitable character;
  - (c) has at least two (2) years' suitable experience as a driver for the vehicle that he/she will be driving; and
  - (d) has passed the appropriate RTI competency test.
- 3. No person shall be employed as a driver if the KZN DOE or the SGB has any reason to believe that the driver is not of suitable character whether on account of any criminal record, section 120 of the Children's Act, No. 38 of 2005 or any other good reason.
- 4. All drivers shall-
  - (a) file regular reports as required by the School Transportation Supervisor;
  - (b) generally, provide safe and efficient transportation so that learners may enjoy the fullest possible advantage from the education curriculum and extra-curricular programs;
  - (c) obey all applicable laws, policies and procedures;

- (d) follow the school's guidelines for maintaining order on the vehicle;
- (e) keep the assigned vehicle clean;
- (f) adhere to an assigned schedule;
- (g) check the vehicle before each operation for mechanical defects;
- (h) notify the proper authority in case of mechanical failure or lateness;
- (i) ensure that they are in possession of a list of all learners being transported which list shall contain *inter alia* the information set out in paragraph 12(5)(b)(ii) and (iii);
- (j) discharge students only at authorised stops;
- (k) exercise responsible leadership;
- (I) transport only authorised students;
- (m) report all accidents and complete required reports;
- enforce safety regulations and the learner code of conduct on the vehicle;
- (o) treat students and co-workers with respect and dignity;
- (p) shall not allow the number of learners travelling in the vehicle to exceed the legal carrying capacity; and
- (q) ensure that prior to any trip they are in possession of a cell phone or other means of communication which can be used in the case of an emergency.

 The aforegoing provisions shall be subject to the KZN DOE's Transport Policy in respect of state vehicles.

### Attendants-

- No person shall serve as an attendant on a vehicle for learners with special needs unless he/she has met the requirements laid down by the KZN DOE and school administration.
- 7. The provisions applicable to drivers in paragraph 11.3 above shall apply *mutatis mutandis* to all attendants.
- 8. The attendant is obliged to report to the School Transportation Supervisor.
- 9. He/She is required to assist school staff, parents and school drivers.
- 10. His/Her responsibilities include the following-
  - (a) load, unload, and properly secure all students dependent on mobility assistive aids or mobile seating devices;
  - (b) properly secure all assistive devices and equipment as necessary on an individual basis;
  - (c) follow school guidelines for maintaining order on the vehicle;
  - (d) monitor all students who are medically challenged;
  - (e) treat students and co-workers with respect and dignity; and
  - (f) assist the school driver in emergency situations and evacuations.

11. In the event of the attendant not being available on a particular trip, the school Principal shall be entitled to appoint a staff member or members as a substitute for the attendant for the duration of the attendant's absence.

## 12. EMERGENCY EVACUATION PLAN

- In the event of an emergency the driver shall take all reasonable steps to deal with the specific emergency including where necessary-
  - (a) to park the vehicle;
  - (b) to engage the parking brake;
  - (c) to place the manual transmission in either first or reverse gear and automatic transmission in park;
  - (d) in the event of a possible threat and dangerous situation, or if the location is unsafe due to a fire or health risk, to decide on evacuation;
  - (e) to manually deploy lifts for evacuation purposes; and
  - (f) to ensure that his/her instructions on evacuation or any other course of action is given clearly and understood by all the occupants.
- 2. In the event of an evacuation, the vehicle driver/attendant must-
  - (a) release passengers from their passenger restraints or seat belts by unbuckling or cutting (if passengers are in a wheelchair, first remove the passenger, then, if time permits, recover the wheelchair);

 (b) move the passengers from the seat or wheelchair to floor level (If passengers can walk, assist to a standing position);

14

- (c) move passengers to the best usable exit;
- (d) move passengers at least 50 metres away from the vehicle; and
- (e) assist the learner back into the wheelchair if the wheelchair can be safely recovered and conditions permit.
- 3. The driver shall ensure that the vehicle is always equipped with an approved safety and first aid kit which must include-
  - (a) gloves;
  - (b) towelettes;
  - (c) cold pack bandages;
  - (d) CPR mask;
  - (e) gauze;
  - (f) tape;
  - (g) scissors;
  - (h) seat-belt cutter;
  - (i) fire blanket; and
  - (j) approved body fluid clean up kit.
- 4. The driver shall ensure that the kit is checked at least once a month and after an emergency.
- 5. In the case of an emergency the following procedure must be adopted-
  - (a) notify the dispatcher EMERGENCY SERVICES (10111);
  - (b) ensure that all necessary information is provided including the following
    - i. name of school and address; and/or

 ii. learner's name, birth date, disability and nature of the problem; and/or

15

- iii. any medication taken by the learner.
- 6. Contact the learner's parent or guardian-
  - (a) to enquire
    - i. if transport is available;
    - ii. whether anyone else should be notified and if so, establish that person's name and phone number;
    - iii. if there are any recent symptoms, altered or new medication, or anything else that the paramedics may need to know; and
  - (b) to request the parent/guardian to keep his line free and regularly update him/her on the status of the situation.
- Following an emergency, the school's administration and the KZN DOE should be notified immediately.

## 13. TRANSPORTATION OF STUDENTS IN WHEELCHAIRS OR OTHER MOBILITY ASSISTIVE DEVICES

 Whenever it is possible or feasible, wheelchair passengers may be transported in a regular vehicle or car seat (which meets all regulation standards). A person transported in this manner must be fitted with a dynamically tested occupant restraint (i.e., a lap/shoulder belt assembly or a child car seat). Wheelchairs may be transported unoccupied when appropriately secure. 2. When wheelchair transportation is necessary, a four-point wheelchair tie-down should be used.

16

- 3. Whenever possible or feasible, an occupant restraint system involving a lapbelt and shoulder harness should be used.
- 4. Factors to be considered with this occupant restraint system are-
  - (a) The occupant needs to be secured separately from the chair, and at no time should the occupant carry any of the load of the wheelchair or its securement system. Wherever possible the occupant's restraint should be attached to the rear wheelchair tie-down belt rather than the floor to ensure that no load transfer occurs through stretching or release of the wheelchair tie-down belts. (NOTE: The tie-down belt system must be able to accommodate the increased weight of the occupant and his/her securement.) If it attaches to the floor, further investigation is necessary.
  - (b) A variety of belts and positions should be available through the use of a retraction system and/or multi-attachment track system to attach the shoulder belt to the vehicle. Crash-tested equipment should be used.
  - (c) Installation of the shoulder restraint to the vehicle should be at/or above and slightly behind the level of the shoulder joint of the occupant. The goal is to have the shoulder belt, contract the occupant over the clavicle (or collar bone) while avoiding the neck area. The lap belt portion must contact the hard structures of the pelvis (namely the iliac crests) and avoid the soft abdominal areas.

### 14. FRAMEWORK

- 1. Use of a vehicle transporting learners with special needs
  - (a) A KZN vehicle transporting learners with special needs shall be used only for school activities as defined in the SASA.

- (b) Prior written consent must be obtained from the KZN DOE if a vehicle allocated to a particular school is used by another school or by an employee of the KZN DOE.
- (c) Under no circumstances shall vehicles owned by the KZN DOE be used for party political purposes or industrial action.
- 2. Passengers
  - (a) No persons other than learners who have qualified for learner transport shall be conveyed in a vehicle unless such persons are authorised in writing by the school Principal.
  - (b) Under no circumstances must the driver convey any passengers who are not authorised to use the vehicle and in the event of him/her doing so he/she shall be liable to disciplinary proceedings and/or personal liability. The KZN DOE will not be liable for any damages arising out of injury to such unauthorised persons.
- 3. Authority to use a vehicle
  - (a) No trips shall be undertaken without the school Principal, failing him/her, the district transport officer signing an appropriate trip authority. In the event of the driver breaching this provision, he/she shall be personally liable for any damages in consequence of the trip and shall forfeit state protection.

(b) The signed trip authority must be carried on the vehicle and a copy thereof filed at the transport office.

18

- (c) The school Principal or his/her delegate must record the condition of the vehicle, the quantity of fuel in the tank, the logbook and petrol card numbers which must be signed by the driver. The driver takes responsibility for the vehicle at that point. The driver must hand in all petrol/diesel/oil purchase slips to the school Principal for checking after each trip.
- 4. Overnight parking

In normal circumstances vehicles must be parked at official locations. The school Principal or his/her delegate must allocate an approved parking place for each vehicle. The parking places should be lockable or have 24-hour security. When the vehicle is away from its home base, the driver must use a steering or gear lock on the vehicle. Where secure facilities are not available, the vehicle should be parked at the nearest official property e.g. police station. The driver of the vehicle is responsible for ensuring that the vehicle is parked as safely as circumstances permit.

5. Logbooks, petrol cards, vehicle keys, vehicle equipment. The driver takes responsibility for the logbook, keys and petrol card once the vehicle issue form has been signed until the vehicle has been returned to the transport officer at the end of the journey. All vehicle keys must be safely secured (preferably in a locked container) in the transport office when the vehicle is not in use. A spare set of keys must be kept in a secure place, e.g. the office safe.

The petrol card is to be treated as cash and the driver will be held responsible for all transactions whilst it is in his/her possession. All fuel receipts must be kept and made available when the vehicle is returned to the school Principal

19

or delegated person. It is the responsibility of the driver to fill in the vehicle logbook legibly and accurately. Loose equipment such as the spare wheel, toolkit, jack and any other extras will be checked at the time of issuing the vehicle and will remain the responsibility of the driver until such time as the vehicle is returned to its base.

## 15. MANAGEMENT SYSTEMS

- 1. The following key indicators must be kept for each vehicle by the school administration and the district director-
  - (a) fuel utilization (km/l);
  - (b) actual kilometres travelled;
  - (c) total maintenance cost;
  - (d) maintenance cost per quarter; and
  - (e) running cost per quarter.
- 2. The school Principal or delegated person must monitor the indicators and address shortcomings or any irregularities immediately.
- The disposal of vehicles withdrawn from service must be effected in accordance with the provisions of the Treasury Instructions and the Tender Regulations.
- 4. The Head: Education may authorize the use of privately owned vehicles where it is cost-effective to do so. Subsidy funding, school fees and any other legitimate source may be used for such purpose.

## 16. LOGBOOKS

1. Log-sheets must be completed in every detail, during or immediately after a trip by the driver.

#### 20

- 2. Supplies of logbooks or forms are obtainable from the Government Printer or the KZN DOE.
- The school Principal, delegated person or the official using the vehicle must take the necessary care with regard to the safe custody of the logbook, keys and vehicle card.

## 17. LOAD ON VEHICLES

The load on any KZN DOE vehicle may not exceed the maximum recommended by the manufacturer of the vehicle. The school administration and/or the driver may be held personally liable for any punishment that may be imposed by any court for any infringement of overloading. If a load is transported on or in a vehicle, care must be taken that it is properly safeguarded at all times in order to prevent any potential damage or loss. Damage or loss caused by overloading or negligent control over a load on vehicles will be recovered from the school administration and/or the driver.

## 18. <u>CO-OPERATION OF OFFICIALS AND EMPLOYEES TO PROMOTE</u> <u>EFFICIENCY IN THE OPERATION OF VEHICLES</u>

 Vehicles are subject to inspection by KZN DOE officials to ensure that learner transport is in a proper state of repair and efficiency and that the required instructions are complied with. Persons in charge of learner transport must furnish all information required by such officials.  Officials or employees should refrain from using green ink or pencils when completing any documents in connection with the use and maintenance of state vehicles.

21

3. Non-compliance with the KZN Learner Transport Policy, any circulars or directives issued by the Heads: Education and Transport or appearing on forms or in books used in connection with official travelling and transport, will render the offending officials liable to disciplinary action and, in certain cases, to making good any loss.

## 19. ROADWORTHINESS OF VEHICLES

- The driver of a vehicle must at all times ensure that the vehicle is in a roadworthy condition with particular emphasis on the steering, the brakes, the lights, the wheel nuts, the state of the tyres and safety belts.
- 2. Any defects discovered must be remedied before any resultant damage. Such defects include excessive engine heating and lack of oil pressure. In these instances, the engine must be switched off immediately. The vehicle shall not be driven further until the problem is rectified. In such a case the radiator cap must not be removed until the engine has cooled down, and depending on the possible cause or the circumstances, water may then be added but only while the engine is idling.
- 3. The driver must pay proper attention to the dash gauges and indicators, and take appropriate action immediately should anything untoward be noticed.

 A roadworthy certificate as required by Regulation 267 of the Road Traffic Act, No. 29 of 1989, and an Operator Card for vehicles exceeding 3 500 kilograms must be displayed at all times for all makes of vehicles.

#### 22

## 20. SAFE DRIVING

- Traffic and any other regulations applicable to users of the road must be strictly observed at all times. Where these rules are not observed, the drivers shall be personally liable for any penalties imposed.
- 2. The applicable speed limit must not be exceeded at any time.
- 3. Users of vehicles must obey the rules of the road at all times.

# 21. SAFE CUSTODY OF VEHICLES

Officials in charge of vehicles must ensure that the vehicles are adequately garaged or parked and must at all time take all reasonable steps to safeguard them including the accessories and tools, against theft, irregular use, damage and fire. Under no circumstances may articles or documents, whether State or private property, be left on or under the seats, on the floor on in the glove box of a vehicle while such vehicle is parked and left unguarded. If such articles or documents must of necessity be left in the vehicle, they must be locked away in the boot. When, on account of their mass and/or size, it is impracticable to move articles to the boot of the vehicle, the driver or other responsible official must take all possible and practical precautions for the safeguarding of such property before leaving the vehicle unattended. Officials or employees will be held personally liable for any loss to or from the vehicles caused through non-observance of these provisions.

## 22. GARAGING AND PARKING OF VEHICLES

1. Where possible state vehicles must be garaged or parked on State premises. Under no circumstances may the vehicles be garaged on State premises, under carports or on parking sites where unauthorised persons have free access. The necessary measures must be taken at all times to safeguard vehicles against loss or theft.

23

- 2. In the case of vehicles on tour, the most suitable arrangements must be made where facilities for official garaging are not available, and any expenditure incurred in this connection must be borne by the school using the vehicle.
- 3. Where a driver makes use of parking meters and parking lots while on duty, the expenditure actually and necessarily incurred must be refunded to him/her by his/her school.

# 23. <u>DISPLAY OF REGISTRATION PLATES AND LICENCE DISCS ON</u> <u>STATE VEHICLES</u>

Save for the usual registration number plates and other approved plates or marks to indicate the KZN DOE's ownership of a vehicle, no marks, special or private insignia, mascots, stickers or advertising material may be displayed on such vehicle without the approval of the Head: KZN DOE.

# Section 3: General

# 24. PROGRAMME MANAGEMENT COMMITTEE

- 1. A Programme Management Committee shall be appointed jointly by the Heads: Education and Transport and shall-
  - (a) comprise at least ten (10) members from both Departments and shall include -

- i. the KZN DOT, Deputy Director-General: Transportation Services;
- ii. Chief Financial Officers KZN DOE and KZN DOT;
- iii. the Chief Directors KZN DOE and KZN DOT responsible for the learner transport programmes;

24

- iv. the Responsibility Manager: KZN DOT: Public Transport Services;
- v. the Responsibility Manager: KZN DOE: Learner Transport Directorate;
- vi. KZN DOE: Director: Inclusive Education; and
- vii. one official from each Department;
- (b) be chaired by the KZN DOT, DDG: Transportation Services.
- 2. The Programme Management Committee shall-
  - (a) discuss all matters related to the planning, management, and implementation of the learner transport programmes. It shall focus on a needs-driven budget for learner transport and other related financial and budgetary issues in compliance with provisions of the Public Finance Management Act, 1999, and the provisions of the Division of Revenue Act, 2009;
  - (b) formulate the budget including projected expenditure in all areas of the provision of the services, monitoring, emergency services/variations and any other need that might arise; and
  - (c) conduct quarterly meetings.

## 25. MONTHLY OPERATIONAL MEETINGS

- 1. Monthly operational meetings shall be held for the purposes of inter alia-
  - (a) assessing the quality of service delivery;
  - (b) ensuring compliance with contractual obligations;

25

- (c) assessing the need for any variations to routes or operators and making any recommendations in respect thereof;
- (d) assessing the need for maintenance of vehicles transporting learners to public special schools and making recommendations in respect thereof;
- (e) evaluating the need for procurement of additional vehicles for public special schools and making recommendations in respect thereof; and
- (f) making recommendations to the Programme Management Committee in respect of any matter related to learner transport in general.

## 26. <u>REPORTING</u>

- The implementing departments must compile quarterly implementation reports to the National Departments of Transport and Basic Education. The reports must be signed off by the Heads: Transport and Education before it is submitted to the National Departments.
- 2. Officials from the implementing departments shall report to the quarterly meetings of the National Learner Transport Steering Committee on all learner transport matters dealing with *inter alia* learners being transported in the Province including learners at public special schools and learners being transported in state vehicles.

# 27. <u>MONITORING OF LEARNER TRANSPORT BY SCHOOLS AND</u> <u>DISTRICTS</u>

 At the most basic level, the daily monitoring of learner transport must be carried out at the school level by such persons as are appointed by the school Principal.

26

- Written complaints from learners and parents must be resolved by the school Principals wherever possible and in appropriate circumstances Principals must forward the complaints to the district director for attention.
- 3. The district director must attend to the complaints and if necessary escalate the matter in writing to Head Office.

## 28. PLANNING

- 1. The National Policy emphasizes the need for the Province to ensure adequate planning to meet its objectives.
- The National Policy specifically requires Provincial strategies and any local government plans must be approved by the MEC (or MEC's) in charge of the implementation of the learner transport programmes and to submit same to the DOT.
- 3. The Province shall prepare implementation plans in accordance with such framework as may be provided for the implementation of the National Policy.
- 4. In the absence of such framework the KZN Learner Transport Policy shall prevail.
- 5. If a national framework is provided by the DOT then those provisions shall supersede the provisions of the KZN Learner Transport Policy.

6. Any plans for the implementation of the Province's learner transport programs shall specify how the Province intends meeting the needs of all learners who are eligible for learner transport.

27

 The KZN DOE and KZN DOT shall review the state of learner transport at least every three years and introduce further plans for an interval of five years at a time.

# 29. CO-OPERATION WITH CIVIL SOCIETY

The KwaZulu-Natal Provincial Government shall be entitled to engage with civil society to procure funding for learner transport subject to the approval of the National Government.

ð		transport Department:		GAZETTE
4	Called Barrier	Transport Province of KwaZulu-Natal		REGION: ALL
1)	Application Nur	nber: APP0104253	2)	Gazette Number: LGKZNG39-2020-JAN
3)	••	GLE LINER TRANSPORT (PTY) LTD '570/07	4)	Applicant Address: PO BOX 4183 WILLOWTON PIETERMARITZBURG 3200
5)	Existing Licenc ID NO. 1996/000	e Holder: LINEREAGLE CC LINEREAGLE CC 3307/23	6)	3200 Existing Licence Holder Address: 231 ROYSTON ROAD PIETERMARITZBURG 3201
	<b>T</b>			3201
7) 9)	Vehicle Type: B	tion: NORMAL TRANSFER AND CONVERSION	8) 10)	Operating Licence Number: 254662 1 X 70 (SEATED) + 0 (STANDING)
11)	Region: UMGUN		10)	
12.1	KZPRERC27745 ROUTE	88 - ANNEXURE A1		
	PIETERMARITZI BARAGWANATH TO THE TERMIN OF RANDFONTE FROM THE CEN MARKET ROAD CANNONGATE I	IAL POINT SITUATED IN FRONT OF ROBINSONS EATING H EIN. TENARY ROAD TERMINAL POINT CONTINUE ALONG CEN TO ITS JUNCTION WITH LEOPOLD STREET AND CANNON ROAD BEARING RIGHT INTO THE WESTERN FREEWAY, AI	VIA HARRIS VNSHIP JOH HOUSE IN R TENARY RO IGATE ROAI ND CONTIN	SMITH (MAGISTERIAL DISTRICT OF HARRISMITH), VIA HANNESBURG IN THE MAGISTERIAL DISTRICT OF JOHANNESBURG ANDFONTEIN WHICH IS SITUATED IN THE MAGISTERIAL DISTRICT DAD BEARING LEFT INTO MARKET ROAD CONTINUE ALONG D, AT THIS JUNCTION TURN RIGHT AND CONTINUE ALONG UE ALONG THE WESTERN FREEWAY WHICH BECOMES THE N3
	OFF RAMP TO I DISTRICT OF PI JUNCTION WITH AT THIS JUNCTI JUNCTION WITH ALONG THE OH OHRTMANN RO STREET CONTIL PIETERMARITZI TO ITS JUNCTIC BOSHOFF STRE ALONG CHATTE JUNCTION WITH	TS JUNCTION WITH STAPLETON ROAD AT THIS JUNCTION NETOWN) TO ITS JUNCTION WITH OLD MAIN ROAD, AT TH I RICHMOND ROAD, AT THIS JUNCTION BEAR LEFT AND ( ION TURN RIGHT ONTO THE R613 ON-RAMP AND CONTIN I THE ORTHMANN ROAD OFF RAMP (MAGISTERIAL DISTF RTMANN ROAD OFF RAMP TO ITS JUNCTION WITH OHRT AD TO ITS JUNCTION WITH ECHO ROAD AT THIS JUNCTIO NUE ALONG EAST STREET TO ITS JUNCTION WITH PIETE BURG STREET TO ITS JUNCTION WITH COMMERCIAL ROV IN WITH LONGMARKET STREET AT THIS JUNCTION TURN EET AT THIS JUNCTION TURN LEFT AND CONTINUE ALON RTON ROAD BEARING RIGHT AROUND THE TRAFFIC CIR I THE NS ON RAMP AT THIS JUNCTION BEAR RIGHT AND	N TURN RIG HIS JUNCTI CONTINUE . UE ONTO T RICT OF PIE MANN ROA DN TURN R RMARITZ S AD AT THIS I LEFT AND G BOSHOF CCLE INTO T CONTINUE	IGHT AND CONTINUE ALONG ECHO ROAD WHICH BECOMES EAST TREET AT THIS JUNCTION TURN LEFT AND CONTINUE ALONG JUNCTION TURN LEFT AND CONTINUE ALONG COMMERCIAL ROAD CONTINUE ALONG LONGMARKET STREET TO ITS JUNCTION WITH F STREET WHICH BECOMES CHATTERTON ROAD CONTINUE TOWN BUSH ROAD, CONTINUE ALONG TOWN BUSH ROAD TO ITS ALONG THE N3 ON RAMP BEARING LEFT ONTO THE N3, CONTINUE
	CONTINUE ALO LEFT AND CON- THIS JUNCTION GARAGE. FROI RIVER I HOWICI CONTINUE ALO CONTINUE ALO (MAGISTERIAL I THE HARRISMI WITH THE R103 AT THIS JUNCTI JUNCTION BEAL ALONG THE M2 TO ITS JUNCTIC	NG THE MOOI RIVER OFF RAMP TO ITS JUNCTION WITH T TINUE ALONG THE MAIN MOOI RIVER \ GREYTOWN ROAD TURN RIGHT AND CONTINUE ALONG THE MOOI RIVER \ 1 M THE MOOI RIVER HIGHWAY GARAGE TURN RIGHT INTO K ROAD (R103) TO ITS JUNCTION WITH THE MAIN MOOI R NG THE MAIN MOOI RIVER/GREYTOWN ROAD R622) TO II NG THE MAIN MOOI RIVER/GREYTOWN ROAD R622) TO II NG THE MAIN MOOI RIVER/GREYTOWN ROAD R622) TO II NG THE MAIN MOOI RIVER/GREYTOWN ROAD R622) TO II SO THE MAIN MOOI RIVER/GREYTOWN ROAD R622) TO II AT THE BALFOUR INTERCHANGE. AT THIS JUNCTION BE ION TURN LEFT AND CONTINUE ALONG THE R103 TO ITS R RIGHT ONTO THE N3 AND CONTINUE ALONG THE N3 TO TO ITS JUNCTION WITH THE BENROSE GLIDE OFF, AT TH NWITH RUVEN ROAD, AT THIS JUNCTION TURN RIGHT A	THE MAIN M (R622) TO HOWICK R( THE MOOI IVER \ GRE IS JUNCTIC TINUE ALOI IE STREET JUNCTION JUNCTION JUNCTION JUNCTION O ITS JUNCTI ND CONTIN	TION WITH THE M2 AT THIS JUNCTION BEAR LEFT AND CONTINUE ON BEAR LEFT AND CONTINUE ALONG THE BENROSE GLIDE OFF NUE ALONG RUVEN ROAD TO ITS JUNCTION WITH MAIN REEF ITS JUNCTION WITH WOLHUTER STREET, AT THIS JUNCTION BEAR
	LEFT AND CON STREET TO ITS MOSELEY STRE STREET, AT THI INTO JEPPE STI CONTINUE ALO STREET TO ITS NOORD STREET TWIST STREET TWIST STREET TUIST STREET RIGHT AND BEA RIGHT AND BEA RIGHT AND BEA RIGHT AND BEA RIGHT CONTINU SITUATED IN TH JUNCTION WITH DRIVE CONTINU REEF ROAD (RA ALONG RANDFC WHICH IS SITU/ ALTERNATIVEL' ROUTE	INUE ALONG WOLHUTER STREET TO ITS JUNCTION WITH SIEMERT ROAD, AT THIS JUNCTION BEA SET. AT THIS JUNCTION TURN LEFT INTO MOSELEY STREE IS JUNCTION TURN RIGHT AND CONTINUE ALONG END S REET AND CONTINUE ALONG JEPPE STREET TO ITS JUN NG WANDERERS STREET, TO ITS JUNCTION WITH SMITS JUNCTION WITH KLEIN STREET, AT THIS JUNCTION TUR IT TERMINAL POINT. FROM THEN NOORD STREET TERMIN BUS LANE AT THIS JUNCTION TURN LEFT AND CONTINUE S JUNCTION TURN LEFT AND CONTINUE ALONG WOLMAF (WHICH BECOMES SMIT STREET) CONTINUE ALONG THE M1 ANNESBURG IN THE MAGISTERIAL DISTRICT OF JOHANI RE LAGISTERIAL DISTRICT OF JOHANNESBURG TURN LE ANNESBURG IN THE MAGISTERIAL DISTRICT OF JOHANI E MAGISTERIAL DISTRICT OF JOHANNESBURG TURN LE 1 ROODEPOORT ROAD, AT THIS JUNCTION TURN RIGHT / JE ALONG IKWEZI DRIVE WHICH BECOMES DOBSONVILLE	H END STR AR RIGHT A ET AND CC TREET TO I CTION WITI STREET, AT NAL POINT E ALONG TI RANS STRE MITH STRE DITS JUNC IE BARAGW NESBURG. FT AND CO AND CONTI E ROAD, CC 6 MAIN REE IT SITUATE	EET, AT THIS JUNCTION TURN RIGHT AND CONTINUE ALONG END ND CONTINUE ALONG SIEMERT ROAD TO ITS JUNCTION WITH NTINUE ALONG MOSELEY STREET TO ITS JUNCTION WITH END TS JUNCTION WITH JEPPE STREET, AT THIS JUNCTION TURN LEFT WANDERERS STREET, AT THIS JUNCTION TURN RIGHT AND THIS JUNCTION TURN RIGHT AND CONTINUE ALONG SMITH DC ONTINUE ALONG KLEIN STREET TURNING LEFT INTO THE CONTINUE THROUGH THE TERMINAL TO ITS JUNCTION WITH THE HE TWIST STREET BUS LANE TO ITS JUNCTION WITH WOLMARANS ET (WHICH BECOMES VILJOEN STREET), CONTINUE ALONG ST (WHICH BECOMES VILJOEN STREET), CONTINUE ALONG ET (WHICH BECOMES VILLOEN STREET), CONTINUE ALONG ST (WHICH BECOMES VILLOEN STREET), CONTINUE ALONG FOM THE BARGAWANTH THE M1, AT THIS JUNCTION TURN ANATH HOSPITAL TERMINAL POINT SITUATED IN SOWETO FROM THE BARGAWANTH HOSPITAL TERMINAL POINT WHICH IS NITINUE ALONG GDEPOORT ROAD BEARING LEFT INTO IKWEZI JUNTINUE ALONG GODEPOORT ROAD BEARING LEFT INTO IKWEZI JUNTINUE ALONG CHOMES RANDFONTEIN ROAD, CONTINUE D IN FRONT OF ROBINSONS EATING HOUSE, IN RANDFONTEIN
	RETURN JOURN FROM THE TER	IEY MINAL POINT SITUATED IN FRONT OF ROBINSONS EATIN		N RANDFONTEIN WHICH IS SITUATED IN THE MAGISTERIAL E ALONG RANDFONTEIN ROAD WHICH BECOMES MAIN REEF ROAD

FROM THE TERMINAL POINT SITUATED IN FRONT OF ROBINSONS EATING HOUSE IN RANDFONTEIN WHICH IS SITUATED IN THE MAGISTERIAL DISTRICT OF RANDFONTEIN TURN LEFT INTO RANDFONTEIN ROAD AND CONTINUE ALONG RANDFONTEIN ROAD WHICH BECOMES MAIN REEF R41) CONTINUE ALONG MAIN REEF ROAD TO ITS JUNCTION WITH DOBSONVILLE ROAD, AT THIS JUNCTION TURN RIGHT AND CONTINUE ALONG



transport Department: Transport

Province of KwaZulu-Natal

## GAZETTE LGKZNG39-2020-JAN

**REGION: ALL** 

DOBSONVILLE ROAD, BEARING LEFT INTO IKWEZI DRIVE, CONTINUE ALONG IKWEZI DRIVE WHICH BECOMES ROODEPOORT ROAD, CONTINUE ALONG ROODEPOORT ROAD TO ITS JUNCTION WITH THE OLD POTCHEFSTROOM ROAD AT THIS JUNCTION TURN LEFT AND CONTINUE ALONG THE OLD POTCHEFSTROOM ROAD BEARING LEFT INTO THE BARAGWANATH HOSPITAL TERMINAL POINT, SITUATED IN SOWETO TOWNSHIP,

DOBSONVILLE ROAD, BEARING LEFT INTO IKWEZ DRIVE, CONTINUE ALONG IKWEZI DRIVE WHICH BECOMES ROODEPOORT ROAD, CONTINUE ALONG THE OLO POTCHEFSTROOM ROAD BEARING LEFT INTO THE BARAGWANATH HOSPITAL TERMINAL POINT. SITUATED IN SOWETO TOWNSHIP, JOHANNESBURG IN THE MAGISTERIAL OR JOHANNESBURG. FROM THE BARAGWANATH HOSPITAL TERMINAL POINT SITUATED IN SOWETO TOWNSHIP JOHANNESBURG, CONTINUE ALONG THE OLD DOTCHEFSTROOM ROAD TO ITS JUNCTION WITH THE MI, AT THIS JUNCTION TURN LEFT AND CONTINUE ALONG THE OLD DOTCHEFSTROOM ROAD TO ITS JUNCTION WITH THE MI, AT THIS JUNCTION TURN LEFT AND CONTINUE ALONG THE OSLUBE OFF TO ITS JUNCTION WITH SIT BRAAMFONTEN GLIDE OFF, AT THIS JUNCTION BEAR LEFT AND CONTINUE ALONG THE BRAAMFONTEN GLIDE OFF TO ITS JUNCTION WITH SIT BRAAMFONTEN GLIDE OFF, AT THIS JUNCTION BEAR LEFT AND CONTINUE ALONG THE BRAAMFONTEN OLDE OFF TO ITS JUNCTION WITH SIT BRAAMFONTEN GLIDE OFF, AT THIS JUNCTION WITH THE MIST STREET TERMINAL TO ITS JUNCTION WITH SIT BREFT AT THIS JUNCTION TURN ELEFT AND CONTINUE ALONG THE STREET TO ITS JUNCTION TURN RIGHT AND CONTINUE ALONG PLEIN STREET TERMINAL POINT CONTINUE THROUGH THE TERMINAL TO ITS JUNCTION WITH THE TORIS STREET TO ITS JUNCTION WITH RENOTINUE ALONG PLEIN STREET TO ITS JUNCTION WITH BREES STREET, AT THIS JUNCTION TURN LEFT AND CONTINUE ALONG BDITH CAYELL STREET TO ITS JUNCTION WITH HONE ALONG ANG YEN STREET TO ITS JUNCTION WITH ALDEFT AND CONTINUE ALONG BREE STREET TO ITS JUNCTION WITH PAGE AND SHORE STREETS, AT THIS JUNCTION WITH AND ECHT STAND CONTINUE ALONG BREACTION TURN RIGHT AND CONTINUE ALONG BRIES STREET TO ITS JUNCTION WITH PAGE AND SHORE STREET, AT THIS JUNCTION TURN RIGHT AND CONTINUE ALONG BRIES STREET TO ITS JUNCTION WITH AND REEK STREET. AT THIS JUNCTION WITH MARKET STREET, AT THIS JUNCTION TURN RIGHT AND CONTINUE ALONG BRIES STREET TO ITS JUNCTION TURN RIGHT AND CONTINUE ALONG BRIES STREET TO ITS JUNCTION TURN RIGHT AND CONTINUE ALONG AND REES STREET TO ITS JUNCTION TURN RIGHT AND CONTINUE ALONG BRIES STREET TO ITS JUNCTION TURN RIGHT AND CONTINUE ALO INTERCHANGE, AT THIS JUNCTION TURN LEFT AND CONTINUE ALONG THE MARIANHILL INTERCHANGE TO ITS JUNCTION WITH RICHMOND ROAD, AT THIS JUNCTION TURN LEFT AND CONTINUE ALONG RICHMOND ROAD TO TS JUNCTION WITH OLD MAIN ROAD, AT THIS JUNCTION TURN RIGHT AND CONTINUE ALONG RICHMOND ROAD, AT THIS JUNCTION TURN RIGHT AND CONTINUE ALONG OLD MAIN ROAD, AT THIS JUNCTION WITH STAPLETON ROAD, AT THIS JUNCTION TURN RIGHT AND CONTINUE ALONG STAPLETON ROAD, AT THIS JUNCTION TURN RIGHT AND CONTINUE ALONG STAPLETON ROAD TO THE N3 ON RAMP AT THIS JUNCTION TURN LEFT AND CONTINUE ALONG THE N3 ON RAMP BEARING LEFT ONTO THE N3, CONTINUE ALONG THE N3 ON RAMP BEARING LEFT ONTO THE N3, CONTINUE ALONG THE N4 ONTO THE N3, CONTINUE ALONG DUTCH ROAD, CONTINUE ALONG OLD DUTCH ROAD, WHICH BECOMES THE WESTERN FREEWAY. CONTINUE ALONG THE WESTERN FREEWAY BEARING LEFT INTO OLD DUTCH ROAD, CONTINUE ALONG OLD DUTCH ROAD, WHICH BECOMES ALICE STREET, CONTINUE ALONG ALICE STREET TO ITS JUNCTION WITH CROSS STREET, AT THIS JUNCTION TURN LEFT AND CONTINUE ALONG CROSS STREET TO ITS JUNCTION WITH CARLISLE STREET AT THIS JUNCTION TURN LEFT AND CONTINUE ALONG CROSS STREET TO ITS JUNCTION WITH CARLISLE STREET AT THIS JUNCTION TURN LEFT AND CONTINUE ALONG CROSS STREET TO THE SUNCTION WITH CARLISLE STREET AT THIS JUNCTION TURN LEFT AND CONTINUE ALONG CROSS STREET TO ITS JUNCTION WITH CARLISLE STREET AT THIS JUNCTION TURN LEFT AND CONTINUE ALONG CROSS STREET TO THE SUNCTION WITH CARLISLE STREET AT THIS JUNCTION TURN LEFT AND CONTINUE ALONG CROSS STREET TO THE SUNCTION WITH CARLISLE STREET AT THIS JUNCTION TURN LEFT AND CONTINUE ALONG CROSS STREET TO THE SUNCTION WITH CARLISLE STREET AT THIS JUNCTION TURN LEFT AND CONTINUE ALONG CROSS STREET TO THE SUNCTION WITH CARLISLE STREET AT THIS JUNCTION TURN LEFT AND CONTINUE ALONG CROSS STREET TO THE SUNCTION WITH CARLISLE STREET AT THIS JUNCTION TURN LEFT AND CONTINUE ALONG CROSS STREET TO THE SUNCTION WITH CARLISLE STREET TO THE SUNCTION WITH CARLISLE STREET TO THE SUNCTION WITH CARLISLE STREET TO THE SUNCTION WITH CARLISL ALTERNATIVELY ROUTES TO BE PRESCRIBED BY THE RELEVANT LOCAL AUTHORITY

SUBJECT TO THE CONDITION THAT THIS TRANSPORTATION MAY BE CONDUCTED ONLY BY MEANS OF A SINGLE DECKER BUS WITH A SEATING CAPACITY OF NOT LESS THAN SIXTY PASSENGERS AND SUBJECT TO THE RESTRICTION THAT NO INTERMEDIATE PERSONS BE CONVEYED BETWEEN BARAGWANATH AND LERATONG HOSPITAL ON THE

FORWARD AND RETURN TRIPS

THE CONVEYANCE OF PASSENGERS AND THEIR PERSONAL EFFECTS:

ROUTE THE CONVEYANCE OF PASSENGERS AND THEIR PERSONAL EFFECTS: FROM THE CENTENARY ROAD TERMINAL POINT CONTINUE ALONG CENTENARY ROAD WHICH ON CROSSING ALICE STREET, BECOMES MARKET ROAD, CONTINUE ALONG MARKET ROAD TO ITS JUNCTION WITH LEOPOLD STREET, AT THIS JUNCTION TURN RIGHT AND CONTINUE ALONG THE OHRTMANN ROAD OFF RAMP (PIETERMARITZBURG), AT THIS JUNCTION TURN LEFT AND CONTINUE ALONG OHRTMANN ROAD TO ITS JUNCTION, THE OHRTMANN ROAD OFF RAMP (PIETERMARITZBURG), AT THIS JUNCTION TURN LEFT AND CONTINUE ALONG OHRTMANN ROAD TO ITS JUNCTION WITH ECHO ROAD AT THIS JUNCTION, TURN RIGHT AND CONTINUE ALONG ECHO ROAD BEARING LEFT INTO EAST STREET, CONTINUE ALONG FAS STREET TO THE EAST STREET TERMINAL POINT, FROM THE TERMINAL POINT, RETURN ALONG EAST STREET TO ITS JUNCTION WITH CHURCH STREET, AT THIS JUNCTION TURN LEFT AND CONTINUE ALONG CHURCH STREET TO THE N3 ON RAMP, AT THIS JUNCTION TURN LEFT AND CONTINUE ALONG THE ON RAMP TO ITS JUNCTION WITH THE N3, AT THIS JUNCTION TURN LEFT AND CONTINUE ALONG THE MOOIRIVER PLAZA TURN OFF, AT THIS JUNCTION TURN LEFT AND CONTINUE TO THE MOOIRIVER HIGHWAY GARAGE. FROM THE MOOIRIVER HIGHWAY GARAGE RETURN TO THE MOOIRIVER PLAZA AND JOIN N3. PROCEED PAST TUGELA TOLL TO HARRISMITH AND THEN RIGHT INTO MCKEHNIE STREET PAST SIR HENRY MOTEL INTO HARRISMITH BUS RANK. FROM HARRISMITH BUS RANK CONTINUE ALONG MCKEHNIE STREET TO JOIN N3 AND TO CONTINUE ALONG THE N3 TO JOIN THE M2 WEST AND CONTINUE ALONG THE M2 SOUTH AND THEN CONTINUE VIA THE SHORTEST ROUTE TO THE BARAGWANATH HOSPITAL FROM THE BHARAGWANATH HOSPITAL TERMINAL POINT WHICH IS SITUATED IN THE MAGISTERIAL DISTRICT OF JOHANNESBURG TURN LEFT AND CONTINUE ALONG THE OLD POTCHEFSTROOM ROAD TO ITS JUNCTION WITH ALONG KWEYI DRIVE WHICH BECOMES DOBSONVILLE ROAD, CONTINUE ALONG DOBSONVILLE ROAD TO ITS JUNCTION WITH MAIN REEF ROAD (R41) WHICH BECOMES RANDFONTEIN NUML FET AND CONTINUE ALONG ROAD DOT THAD SUNCTION WHITH MAIN REEF ROAD (R41) WHICH BECOMES RANDFONTEIN NUML FET OND IN MAND CONTINUE ALONG DOBSONVILLE ROAD TO ITS JUNCTION WITH MAIN REE

THE ROUTE DESCRIBED ABOVE IN REVERSE. SUBJECT TO THE CONDITION THAT THIS TRANSPORTATION MAY BE CONDUCTED ONLY BY MEANS OF A SINGLE DECKER BUS WITH A SEATING CAPACITY OF NOT LESS THAN SIXTY PASSENGERS AND SUBJECT TO THE RESTRICTION THAT NO INTERMEDIATE PERSONS BE CONVEYED BETWEEN BARAGWANATH AND LERATONG HOSPITAL ON THE

FORWARD AND RETURN TRIPS.

ROUTE

FROM THE TERMINAL POINT SITUATED AT THE STAR OF THE SEA ON ROAD ZD 1847 (MAGISTERIAL DISTRICT OF INGWAVUMA) VIA MKUZE (MAGISTERIAL DISTRICT OF UBOMBO) PONGOLA, PIET RETIEF, ERMELO, BETHAL, TRICHARDT, KINROSS, LEANDRA, DEVON, SPRINGS, JOHANNESBURG, RANDFONTEIN. INWARD JOURNEY

FROM THE TERMINAL POINT SITUATED AT THE STAR OF THE SEA ON ROAD ZD 1847 IN THE (MAGISTERIAL DISTRICT OF INGWAVUMA) CONTINUE ALONG THIS ROAD PAST MANGUZI HOSPITAL TO THE POINT WHERE THIS ROAD BECOMES 522/2, PROCEED ALONG THIS ROAD 522/2 TO THE POINT WHERE THIS ROAD BECOMES 522/1 CONTINUE ALONG ROAD 522/1 TO ITS JUNCTION WITH N2 AND AT THIS JUNCTION TURN TO THE LEFT JOINING N2



Transport Province of KwaZulu-Natal

## GAZETTE LGKZNG39-2020-JAN

**REGION: ALL** 

AND PROCEED ALONG N2 TO ITS JUNCTION WITH ROAD ZM 234 AND AT THIS JUNCTION TURN LEFT AND PROCEED ALONG ROAD ZM 234 TO ITS JUNCTION WITH MAIN STREET. AT THIS JUNCTION KEEP LEFT AND PROCEED ALONG MAIN STREET TO ITS JUNCTION WITH STATION STREET. AT THIS JUNCTION, TURN TO THE RIGHT AND LEFT INTO KUMZE BUS RANK, SITUATED OPPOSITE MKUZE SHOPPING CENTRE (MAGISTERIAL DISTRICT

RIGHT AND PROCEED ALONG N2 TO ITS JUNCTION WITH UNNAMED ROAD AND AT THIS POINT TURN RIGHT AND PROCEED TO GOLELA BORDER GATE OF SWAZILAND. FROM GOLELA BORDER GATE OF SWAZILAND PROCEED ALONG THE UNNAMED ROAD TO ITS JUNCTION WITH N2. AT THIS JUNCTION TURN RIGHT JOINING N2 AND PROCEED ALONG N2 WHICH BECOMES R29 TO THE POINT OPPOSITEINEXT TO PONGOLA SUDTH AFRICAN TRANSPORT SERVICES. FROM THE POINT OPPOSITE: NEXT TO PONGOLA SOUTH AFRICAN TRANSPORT SERVICES CONTINUE ALONG R29 PAST ITSHELEJBA HOSPITAL, MAHAMBA TURN OFF TO SWAZILAND BORDER, PAULPIETERSBURG TURN OFF PROCEED ALONG R29 AND ENTER PIET RETIEF. UPON ENTERING PIET RETIEF OPPOSITE HOSPITAL TURN LEFT INTO GENHARD BUHMER STREET LEFT INTO MANS STREET, LEFT INTO BUS RANK. EXIT RANK RIGHT INTO BADAT STREET, LEFT INTO MANSOOR STREET, RIGHT INTO GERHARD BUHMER STREET LEFT INTO N29. UPON ENTERING TOWN KEEP LEFT WHERE ROAD 29 BECOMES BRAND STREET AND TURN RIGHT INTO MARK STREET CROSS KRUGER STREET AND PROCEED ALONG MARK STREET TO ITS JUNCTION WITH THEO MOCKE STREET, AT THIS JUNCTION TURN TO THE RIGHT AND PROCEED ALONG THEO MOCKE STREET TO ITS JUNCTION WITH PREMIER STREET. AT THIS POINT TURN LEFT JOINING PREMIER STREET WHICH BECOMES R29N17 ECOMES VOORTREKKER STREET TURN RIGHT INTO BORDER STREET LEFT INTO WEDGEWOOD ROAD, RIGHT INTO SLUITER STREET LEFT INTO ONGTHUSE STREET TO BETHAL ROAD. CROSS BETHAL ROAD INTO NELSPAN ROAD LEFT INTO MECURY AVENUE RIGHT INTO SUTER STREET LEFT INTO MECURY AVENUE RIGHT INTO SCHEEPERS STREET, RIGHT INTO KELSPAN ROAD LEFT INTO DECURY AVENUE INTO BUS RANK, EXIT RANK KIND MERCURY AVENUE RIGHT INTO SCHEEPERS STREET, RIGHT INTO CLERCG STREET, LEFT INTO DAMMAL STREET TO BETHAL WHERE R2917 BECOMES SCHEEPERS STREET CONTINUE ALONG THE ROAD, RIGHT INTO SERTEST TO THE STOP STREET, LEFT INTO MERCURY AVENUE RIGHT INTO SCHEEPERS STREET, RIGHT INTO CLERCG STREET, LEFT INTO DAMMAL STREET TO THE STOP STREET, LEFT INTO DEVON, CONTINUE ALONG THE X00AD, CONTINUE ALONG THIS ROAD TO RUTH AND CONTINUE ALONG THIS ROAD DONTINUE ALONG THIS ROAD PROCEED ALONG RHES STRE WITWATERSRAND)

WITWATERSRAND). FROM DIPLOMAT HOTEL SITUATED ON KLEIN STREET IN THE (MAGISTERIAL DISTRICT OF WITWATERSRAND) PROCEED ALONG KLEIN STREET PAST DELVASS STREET AND THEN CROSS NOORD STREET AND TURN LEFT INTO WOLMARANS STREET THEN CROSS RISSIK, HARRISON, BICCARD STREETS AND CONTINUE ALONG WALMARANS STREET WHICH BECOMES SMITH STREET CONTINUE ALONG SMITH STREET TO ITS OFF RAMP WITH ROAD M1 AND THEN JOIN M1 HIGHWAY TO SOWETD. CONTINUE ALONG M1 TO ITS OFF RAMP WITH HIGHWAY M68 AND AT THIS OFF RAMP JOIN M68 AND CONTINUE WITH M68 TO ITS JUNCTION WITH OLD POTCHEFSTROOM ROAD. AT THIS JUNCTION TURN RIGHT INTO OLD POTCHEFSTROOM ROAD UNTIL REACHING BARAGWANATH HOSPITAL SITUATED ON OLD POTCHEFSTROOM ROAD IN THE (MAGISTERIAL DISTRICT OF WITWATERSRAND). FROM BARAGWANATH HOSPITAL SITUATED ON OLD POTCHEFSTROOM ROAD IN THE (MAGISTERIAL DISTRICT OF WITWATERSRAND). ROAD R559 AND PROCEED ALONG THAT ROAD WHICH BECOMES RANDFONTEIN MAIN ROAD, CONTINUE TO EAGLE LINER BUS DEPOT SITUATED IN OUTUATED TO THE ADDIT OF THE ROAD WHICH BECOMES RANDFONTEIN MAIN ROAD, CONTINUE TO EAGLE LINER BUS DEPOT SITUATED IN OUTUATED AND PROCEED ALONG THAT ROAD WHICH BECOMES RANDFONTEIN MAIN ROAD, CONTINUE TO EAGLE LINER BUS DEPOT SITUATED IN CHEVROLET STREET RANDFONTEIN.

ROUTE OUTWARD JOURNEY

THE OUTWARD JOURNEY WILL BE UNDERTAKEN IN THE REVERSE DIRECTION OF THE INWARD JOURNEY. SUBJECT TO THE RESTRICTION THAT NO INTERMEDIATE PASSENGERS BE PICKED UP OR SET DOWN BETWEEN BETHAL, TRICHARDT, KINROSS, LIANDRA, DEVON, ERMELO, DAVEL AND PIET RETIEF

SUBJECT TO THE FURTHER RESTRICTION THAT ABOVE CONVEYANCE MAY ONLY BE UNDERTAKEN BY MEANS OF A SINGLE DECK VEHICLE. THE SEATING CAPACITY OF WHICH IS NOT LESS THAN SIXTY FIVE PASSENGERS CHARTER SERVICE

1.FROM 150 ABERDARE DRIVE, PHOENIX INDUSTRIAL PARK TO ANY POINT WITHIN THE REPUBLIC OF SOUTH AFRICA AND RETURN 2.FROM AIRPORT WITHIN THE REPUBLIC OF SOUTH AFRICA TO SUCH POINTS WITHIN THE REPUBLIC OF SOUTH AFRICA AND RETURN

ANNEXURE A2

ANNIEVALE VIA BARAGWANTH HOSPITAL TO RANDFONTEIN VIA IKWEZI THE CONVEYANCE OF PASSENGERS AND THEIR PERSONAL EFFECTS: FORWARD JOURNEY

FORWARD JOURNEY FROM ANNIEVALE DEPOT ON THE FARM ANNIE 9798, NELLIE 8853, KILKEEL 9132, THIRST 11196, MOY 7549, FAIRBREESE 9210 AND 9884, BLACK-BANK 8715, GREENOCK 8818, SPRINGBOKLAAGTE 9666, DONKER 8455, SURREY 7936, SPOOKMILL 4273 NAAS 8776 CROSS MAGISTERIAL BOUNDRY OF NEWCASTLE AND PROCEED THROUGH KLIPBANK 7943, BIRKENSTOCK 3733, PADDASCHOOL 9096, GROOTGELUK 8534, LEKKERWATER 3732, INVERNESS 8299 AND INTO OSIZWENI TOWNSHIP (MOUNTAINVIEW 8770) VIA TOP RANK TO OSIZWENI DEPOT GATE. FROM OSIZWENI DEPOT GATE VIA MKHANYA STORE AND FOUR ROOMS UPTO THE JUCTION WITH ROAD 483 ON THE FARM JAKKALSPAN 8775, TURN LEFT AND PROCEED ALONG ROAD 483 ONTO THE MADADENI JUNCTION SITUATED ON THE FARM SHUTTLEWORTH 9504, TURN RIGHT AND PROCEED VIA MADADENI HOSPITAL, MADADENI CHECKERS, SECTION ONE AND KWAZULU POLICE STATION AND UPTO THEJUNCTION WITH ROAD 433, TURN RIGHT AND PROCEED ALONG TO THE JUNCTION WITH ROAD 410 TURN RIGHT AND PROCEED ALONG AND JOIN PROVINCIAL ROAD 433, TURN RIGHT AND PROCEED ALONG TO THE JUNCTION WITH ROAD 410 TURN RIGHT AND PROCEED AND JOIN PROVINCIAL ROAD 1/13 (R23) CONTINUE ALONG THROUGH CHARLESTOWN CROSS THE MAGISTERIAL BOUNDRY OF VOLKSRUST AND THE BORDER OF TRANSVAAL AND NATAL PROCEED INTO VOLKSRUST ALONG LAINGSNEK ROAD, TURN LEFT INTO JOUBERT STREET, RIGHT INTO DAN PIENAAR STREET WHICH THEN BECOMES PROVINCIAL ROAD 4 (R23) CONTINUE ALONG PAST PERDEKOP THROUGH MAGISTERIAL DISTRICT OF STANDERTON AND PROCEED INTO STANDERTON ALONG BOTHA STREET, RIGHT INTO VRY STREET, RIGHT INTO BURGER STREET TO THE BUS TERMINUS, CONTINUE FROM THE BUS TERMINUS ALONG LAINOG NER KOAD, TURN LEFT INTO JOUBERT STREET, RIGHT INTO JOAN PIENAAR STREET WHICH THEN BECOMES PROVINCIAL ROAD 4 (R23) CONTINUE ALONG PAST PERDEKOP THROUGH MAGISTERIAL DISTRICT OF STANDERTON AND PROCEED INTO STANDERTON ALONG BOTHA STREET, LEFT JOIN HANDEL STREET RIGHT INTO VRY STREET, RIGHT INTO BURGER STREET TO THE BUS TERMINUS, CONTINUE FROM THE BUS TERMINUS ALONG BURGER STREET TURN RIGHT INTO , LOMBARD STREET, LEFT INTO PROVINCIAL MAIN ROAD NUMBER 4 (R23) AND PROCEED ALONG THROUGH THE MAGISTERIAL DISTRICTS OF GREYLINGSTAD AND BALFOUR TO THE JUNCTION WITH THE N3. PROCEED INTO THE MAGISTERIAL DISTRICT OF HEIDELBERG ALONG ROAD RIO3 JOIN SCHOEMAN STREET, TURN LEFT AND PROCEED ALONG VOORTREKKER STREET TO THE HEIDELBERG BUS TERMINUS. FROM THE TERMINUS PROCEED ALONG VOORTREKKER STREET TO VILJOEN STREET TURN LEFT AND PROCEED TO POORTHIE ROAD TURN LEFT AND PROCEED ALONG TO THE NIGEL ROAD R51 TURN RIGHT AND PROCEED ALONG TO THE N3 OFF-RAMP, TURN LEFT AND JOIN THE N3, PROCEED ALONG THE N3 TO THE JUNCTION WITH VEREENIGING ROAD IN THE MAGISTERIAL DISTRICT OF ALBERTON TURN LEFT AND PROCEED ALONG VEREENIGING ROAD, TUM RIGHT INTO COMBRINK STREET PROCEED TO PUTCO BUS STATION. RETURN VIA THE SAME ROUTE TO VEREENIGING ROAD TUM LEFT AND PROCEED TO HEIDELBERG ROAD (R103), TURN LEFT AND PROCEED ALONG VOORTREKKER ROAD, RE-JOIN HEIDELBERG ROAD (R103) AND PROCEED ALONG TO VICKERS ROAD IN THE MAGISTERIAL DISTRICT OF JOHANNESBURG AND TURN RIGHT, PROCEED ALONG AND JOIN RUVEN ROAD AND PROCEED TO JUNCTION WITH MAIN REEF ROAD, TURN RIGHT AND PROCEED TO PLANTASIE ROAD TURN RIGHT AND PROCEED TO SANDBERG ROAD, TURN RIGHT AND PROCEED TO DENVER HOSTEL. FROM DENVER HOSTEL PROCEED ALONG SANDBERG ROAD TO KRUEGER STREET AND TURN RIGHT PROCEED TO MAIN REEF ROAD AND TURN LEFT AND PROCEED TO WOLHUTER STREET, TURN RIGHT AND PROCEED TO WOLHUTER'S MEN'S HOSTEL. PROCEED TO WOLHUTER STREET, TURN RIGHT AND PROCEED TO WOLHUTER'S MEN'S HOSTEL. PROCEED TO WOLHUTER STREET, TURN RIGHT AND PROCEED TO WOLHUTER'S MEN'S HOSTEL. PROCEED TO



transport Department: Transport

## GAZETTE LGKZNG39-2020-JAN

**REGION: ALL** 

ALONG ROODEPOORT ROAD BEARING LEFT INTO LKWEZI DRIVE, CONTINUE ALONG IKWEZI DRIVE WHICH BECOMES DOBSONVILLE ROAD, CONTINUE ALONG DOBSONVILLE ROAD TO ITS JUNCTION WITH MAIN REEF ROAD (R41) AT THIS JUNCTION TURN LEFT AND CONTINUE ALONG MAIN REEF ROAD (R41) WHICH BECOMES RANDFONTEIN ROAD, CONTINUE ALONG RANDFONTIEN ROAD TURNING RIGHT INTO THE TERMINAL POINT SITUATED IN FRONT OF ROBINSONS EATING HOUSE, IN RANDFONTEIN WHICH IS SITUATED IN THE MAGISTERIAL DISTRICT OF RANDFONTEIN. ALTERNATIVELY ROUTES TO BE PRESCRIBED BY THE RELEVANT LOCAL AUTHORITY

RESTRICTION SUBJECT TO THE CONDITION THAT NO INTERMEDIATE PASSENGERS BE PICKED UP OR SET DOWN BETWEEN BARAGWANATH AND LERATONG HOPITAL ON BOTH THE FORWARD AND RETURN JOURNEY. BOTH POINTS INCLUSIVE ROUTE '

ANNIEVALE VIA BARAGWANATH HOSPITAL TO RANDFONTEIN VIA IKWEZI THE CONVEYANCE OF PASSENGERS AND THEIR PERSONAL EFFECTS:

Province of KwaZulu-Natal

RETURN JOURNEY

THE CONVEYANCE OF PASSENGERS AND THEIR PERSONAL EFFECTS: RETURN JOURNEY FROM THE TERMINAL POINT SITUATED IN FRONT OF ROBINSONS EATING HOUSE IN RANDFONTEIN WHICH IS SITUATED IN THE MAGISTERIAL DISTRICT OF RANDFONTEIN TURN LEFT INTO RANDFONTEIN ROAD CONTINUE ALONG RANDFONTEIN ROAD WHICH BECOMES MAIN REEF ROAD (R41) CONTINUE ALONG MAIN REEF ROAD TO ITS JUNCTION WITH DOBSONVILLE ROAD AT THIS JUNCTION TURN RIGHT AND CONTINUE ALONG DOBSONVILLE ROAD, BEARING LEFT INTO LKWEZI DRIVE, CONTINUE ALONG LKWEZI DRIVE WHICH BECOMES ROODEPOORT ROAD, CONTINUE ALONG ROODEPOORT ROAD TO ITS JUNCTION WITH THE OLD POTCHEFSTROOM ROAD AT THIS JUNCTION TURN LEFT AND CONTINUE ALONG THE OLD POTCHEFSTROOM ROAD BEARING LEFT INTO THE BARAGWANATH HOSPITAL TERMINAL POINT SITUATED IN SOWETO TOWNSHIP, JOHANNESBURG IN THE MAGISTERIAL DISTRICT OF JOHANNESBURG. FROM BARAGWANATH HOSPITAL PROCEED ALONG KIMBERLEY ROAD (R29) JOIN BOOYSENS ROAD, JOIN SAUER STREET, RIGHT INTO BREE STREET, LEFT INTO KING GEORGE STREET, RIGHT INTO NOORD STREET, RIGHT INTO KLEIN STREET TO PUTCO TERMINUS, PROCEED LEFT INTO BREE STREET, LEFT INTO END STREET, RIGHT INTO NOORD STREET, RIGHT INTO KLEIN STREET, LEFT INTO MAN HEEF ROAD TO RUVEN STREET, TURN RIGHT AND PROCEED ALONG KIMBERLEY ROAD (R29) JOIN BOOYSENS ROAD, JOIN SAUER STREET, RIGHT INTO BREE STREET, LIEFT INTO BEACON STREET, RIGHT INTO NOORD STREET, RIGHT INTO KLEIN STREET, LEFT INTO MARKET STREET, RIGHT INTO BERES STREET, TURN RIGHT AND PROCEED ALONG KIMBERLEY ROAD (R29) JOIN BOOYSENS ROAD, JOIN SAUER STREET, RIGHT INTO BETTY STREET, LEFT INTO WOLHUTER STREET TO WULHUTER MEN'S HOSTEL, RROM WOLHUTER MEN'S HOSTEL RETURN ALONG MAIN REEF ROAD TO RUVEN STREET, TURN RIGHT AND PROCEED ALONG COMBRINK STREET TO THE PUTCO BUS STATION, RETURN VIA THE SAME ROUTE TO VEREENIGING ROAD, TURN RIGHT AND PROCEED ALONG COMBRINK STREET TO THE PUTCO BUS STATION, RETURN VIA THE SAME ROUTE TO VEREENIGING ROAD, TURN RIGHT AND PROCEED ALONG COMBRINK STREET TO THE PUTCO BUS STATION, RETURN VIA THE SAME ROUTE TO VEREENIGING ROAD, TURN RIGHT AN BECOMES DAN PIENAAR STREET ON ENTERING VOLKSRUST PROCEED ALONG DAN PIENAAR STREET TO JOUBERT STREET, LEFT ALONG JOUBERT STREET TO LAINGSNEK ROAD, RIGHT ALONG LAINGSNEK ROAD WHICH BECOMES ROAD 1 (R23) PROCEED ALONG ROAD 1 (R23) WHICH BECOMES ROAD 410 PROCEED ALONG ROAD 410 TO ROAD 483, LEFT ALONG 483, TO THE MADADENI JUNCTION SITUATED ON THE FARM SHUTTLEWORTH 9504, TURN LEFT AND PROCEED VIA MADADENI HOSPITAL, MADADENI CHECKERS, SECTION ONE AND KWAZULU POLICE STATION TO THE JUNCTION WITH ROAD 483, TURN LEFT AND PROCEED ALONG 483 TO FARM JAKKALSPAN 8775, TURN RIGHT AND PROCEED VIA FOUR ROOMS, MKHANYA STORE TO OSIZWENI DEPOT GATE, FROM OSIZWENI DEPOT PROCEED VIA TOP RANK (MOUNTAIN VIEW 8770), LNVERNESS 8299, LEKKERWATER 3732, GROOTGELUK 8534, PADDASCHOOL 9096, BIRKENSTOCK 3733, KLIPBANK 7943 CROSS THE BOUNDARY OF NEWCASTLE THROUGH NAAS 8776 SPOOKMILL 4273, SURREY 7936 DONKER 8455, SPRINGBOKLAAGTE 9666, GREENOCK 8818, BLACKBANK 8715, FAIRBREEZE 9210 AND 9884 MOY 7549, THIRST 11196, KILKEEL 9132, NELLIE 8853 TO THE ANNIEVALE DEPOT ON THE FARM ANNIE 9798.

RESTRICTION SUBJECT TO THE CONDITIONS

I) THAT NO INTEMEDIATE PASSENGERS MAY BE PICKED UP OR SET DOWN AT INTERMEDIATE STOPS BETWEEN NEWCASTLE AND STANDERTON ON II) THAT NO PASSENGERS MAY BE PICKED UP BETWEEN ALBERTON TERMINUS AND BARAGWANATH HOSPITAL ON THE FORWARD AND RETURN

**ÍOURNEYS** 

III) THAT NO INTERMEDIATE PASSENGERS BE PICKED UP OR SET DOWN BETWEEN BARAGWANATH AND LERATONG HOSPITAL ON BOTH THE FORWARD AND RETURN JOURNEY BOTH POINTS INCLUSIVE.

ROUTE 2 ANNIEVALE VIA BARAGWANTH HOSPITAL TO RANDFONTEIN VIA RIFLE RANGE ROAD

PASSENGERS AND THEIR PERSONAL EFFECTS:

FORWARD JOURNEY

PASSENCERS AND THEIR PERSONAL EFFECTS: FORWARD JOURNEY FROM ANNIEVALE DEPOT ON THE FARM ANNIE 978, NELLIE 8853, KILKEEL 9132, THIRST 11196, MOY 7549, FAIRBREESE 9210 AND 9884 BLACK-BANK 8715, GREENOCK 8818, SPRINBBOKLAAGTE 9866, DONKER 8455, SURREY 7936, SPOOKMILL 4273, NAAS 8776 CROSS MAGISTERIAL BOUNDRY OF NEWCASTLE AND PROCEED THROUGH KLIPBANK 7943, BIRKENSTOCK 3733, PADDASCHOL 9996, GROOTGELUK 6534, LEKKERWATER 3732, LIVVERNESS 829 AND INTO OSIZVENI TOWNSHIP (MOUNTAINVEW 8770) VIA TO'P RANK TO OSIZVENI DEPOT GATE, FROM OSIZVENI DEPOT GATE, VIA MKHANYA STORE AND FOUR ROOMS UPTO THE JUNCTION WITH ROAD 483 ON THE FARM JAKKALSPAN 8775, TURN LEFT AND PROCEED ALONG ROAD 483 ONTO THE MADADENI JUNCION STUATED ON THE FARM SHUTLEWORTH 9504, TURN RIGHT AND PROCEED ALONG ONTO THE MADADENI JUNCION STUATED ON THE FARM SHUTLEWORTH 9504, TURN RIGHT AND PROCEED ALONG CHADADENI CHECKERS, SECTION ONE AND KWAZULU POLICE STATION AND UPTO THE JUNCTION WITH ROAD 483, TURN RIGHT AND PROCEED ALONG THE JUNCTION WITH ROAD 410 TURN RIGHT AND PROCEED ALONG AND JOIN PROVINCIAL ROAD 413 (R23) CONTINUE ALONG THROUGH CHARLESTOWN CROSS THE MAGISTERIAL BOUNDRY OF VOLKSRUST AND THE BORDER OF TRANSVAAL AND NATAL PROCEED INTO VOLKSRUST ALONG DANGSNEK ROAD, TURN LEFT RIGHT INTO DURGER STREET. TO THE BUNCTION WITH STANDERS PROVINCIAL ROAD 4 (R23) CONTINUE ALONG PAST PERDEKOP THROUGH MAGISTERIAL DISTRICT OF STANDERTON AND PROCEED INTO STANDERTON ALONG BOTHAS STREET. LEFT JOIN HANDEL STREET RIGHT INTO UND STREET, RIGHT INTO DURGER STREET TO THE BUS TERMINUS, CONTINUE ROM THE BUS TERMINUS, ALONG BURGER STREET TURN RIGHT INTO JOINS JOIN SCHOEMAN STREET, TURN LEFT AND PROCEED ALONG TO THE MAGISTERIAL DISTRICT OF HEAUSTON WITH STREET, RIGHT INTO BURGER STREET TO THE LUBSTERMINUS, CONTINUE RUE TAMD PROCEED TO PORTHIE ROAD TURN LEFT AND PROCEED ALONG TO THE MIGENTAL DEPOCEED TO UNTIT THE ASSTREET TO THE HEIDELBERG BUS TERMINUS, FROM THE TERMINUS PROCEED LOADOR STITURI AND PROCEED ALONG TO THE MAGISTERIAL DISTRET TURN VIEL HEND AND PROCEED ALONG TON THE M FROM ANNIEVALE DEPOT ON THE FARM ANNIE 9798, NELLIE 8853, KILKEEL 9132, THIRST 11196, MOY 7549, FAIRBREESE 9210 AND 9884 BLACK-BANK

RESTRICTION



# transport

Department: Transport

# GAZETTE

LGKZNG39-2020-JAN

**REGION: ALL** 

Province of KwaZulu-Natal

SUBJECT TO THE CONDITION THAT NO INTEM1EDINTE PASSENGER'S B PICKED UP OR SET DOWN BETWEEN BARAGWANATH AND LERATONG HOSPITAL ON BOTH THE FORWARD AND RETURN JOURNEY BOTH POINTS INCLUSIVE. ROUTE 2

ANNIEVALE VIA BARAGWANTH HOSPITAL TO RANDFONTETN VIA RIFLE RANGE ROAD

PASSENGERS AND THEIR PERSONAL EFFECTS RETURN JOURNEY

RETURN JOURNEY FROM THE TERMINAL POINT SITUATED IN FRONT OF ROBINSONS EATING HOUSE IN RANDFONTEIN WHICH IS SITUATED IN THE MAGISTERIAL DISTRICT OF RANDFONTEIN, TURN LEFT INTO RANDFONTEIN ROAD AND CONTINUE ALONG RANDFONTEIN ROAD WHICH BECOMES MAIN REEF ROAD (R41) CONTINUE ALONG MAIN REEF ROAD TO ITS JUNCTION WITH BRARGWANATH ROAD, AT THIS JUNCTION TURN RIGHT AND CONTINUE ALONG BARAGWANATH ROAD TO ITS JUNCTION WITH RIFLE RANGE ROAD, AT THIS JUNCTION TURN RIGHT AND CONTINUE ALONG RIFLE RANGE ROAD TO ITS JUNCTION WITH THE OLD POTCHEFSTROOM ROAD AT THIS JUNCTION TURN RIGHT AND CONTINUE ALONG THE OLD POTCHEFSTROOM ROAD AT THIS JUNCTION WITH RIFLE RANGE ROAD, AT THIS JUNCTION TURN RIGHT AND CONTINUE ALONG THE OLD POTCHEFSTROOM ROAD BEARING RIGHT INTO THE BARAGWANATH HOSPITAL TERMINAL POINT SITUATED IN SOWETO TOWNSHIP JOHANNESBURG IN THE MAGISTERIAL

DISTRICT OF JOHANNESBURG

BEARING RIGHT INTO THE BARAGWANATH HOSPITAL TERMINAL POINT SITUATED IN SOWETO TOWNSHIP JOHANNESBURG IN THE MAGISTERIAL DISTRICT OF JOHANNESBURG. FROM BARAGWANATH HOSPITAL PROCEED ALONG KIMBERLEY ROAD (R29) JOIN BOOYSENS ROAD, JOIN SAUER STREET, RIGHT INTO BREE STREET, LEFT INTO KING GEORGE STREET, RIGHT INTO NOORD STREET, RIGHT INTO KUEIN STREET TO PUTCO TERMINUS, PROCEED LEFT INTO BREE STREET, RIGHT INTO NOORD STREET, RIGHT INTO NORDE STREET, LEFT INTO MARKET STREET, RIGHT INTO BORY STREET, RIGHT INTO ROCKEY STREET, JOIN ERROR STREET, LEFT INTO MARKET STREET, RIGHT INTO BEACON STREET, RIGHT INTO ADRES STREET, LEFT INTO MARKET STREET, RIGHT INTO BETY STREET, LEFT INTO WOLHUTER STREET TO WOLHUTER MEN'S HOSTEL FROM WOLHUTER MEN'S HOSTEL RETURN ALONG MAIN REEF ROAD TO RUVEN STREET, TURN RIGHT AND PROCEED TO VICKERS ROAD TURN LEFT AND PROCEED TO HEIDELBERG RAND (R103) TURN LEFT AND PROCEED ALONG VEREENIGING ROAD TO VEREENIGING ROAD, (MAGISTERIAL DISTRICT OF VEREENIGING), TUM RIGHT AND PROCEED ALONG VEREENIGING ROAD TO THE SAME ROUTE TO VEREENIGING ROAD, TURN RIGHT AND PROCEED ALONG COMBRINK STREET. TO THE PUTCO BUS STATION. RETURN VIA THE SAME ROUTE TO VEREENIGING ROAD, TURN RIGHT AND PROCEED ALONG VEREENIGING ROAD TO THE N3, TURN RIGHT AND PROCEED ALONG VOORTREKKER STREET (TO THE PUTCO BUS STATION. RETURN VIA THE SAME ROUTE TO VEREENIGING ROAD, TURN RIGHT AND PROCEED ALONG VEREENIGING ROAD TO THE N3, TURN RIGHT AND PROCEED ALONG VOORTREKKER STREET TO VILJOEN STREET, TURN LEFT AND PROCEED ALONG VOORTREKKER STREET (TO HE PUTCO BUS STERMINUS FROM THE BUS TERMINUS PROCEED ALONG TO THE NIGHT AND PROCEED ALONG VORTREKKER STREET, RIGHT INTO NAMP TURN RIGHT AND PROCEED ALONG VOORTREKKER STREET TO VILJOEN STREET, TURN LEFT AND PROCEED TO POORTHIE ROAD TURN LEFT AND PROCEED ALONG TO THE N3 TO ROAD 4 (R23) TURN LEFT AND PROCEED ALONG THA STREET, RIGHT ALONG LOMBARD STREET, LEFT ALONG BURGER STREET TO AND PROCEED ALONG ROAD 4 (R23) TURN LEFT AND PROCEED ALONG CAD A VICH BECOMES ROAD 4 (R23) TURN LEFT AND PROCEED ALONG LONG AN

RESTRICTION SUBJECT TO THE CONDITIONS: I) THAT NO INTERMEDIATE PASSENGERS MAY BE PICKED UP OR SET DOWN AT INTERMEDIATE STOPS BETWEEN NEWCASTLE AND STANDERTON ON BOTH THE FORWARD OR RETURN JOURNEYS

I) THAT NO INTERMEDIATE PASSENGERS MAY BE PICKED UP BETWEEN ALBERTON TERMINUS AND BARAGWANATH HOSPITAL ON THE FORWARD AND RETURN JOURNEYS.

III) THAT NO INTERMEDIATE PASSENGERS BE PICKED UP OR SET DOWN BETWEEN BARAGWANATH AND LERATONG HOSPITAL ON BOTH THE FORWARD AND RETURN JOURNEY BOTH POINTS INCLUSIVE. ROUTE 3

ANNIEVALE TO BARAGWANATH HOSPITAL – SOWETO FROM ANNIEVALE DEPOT ON THE FARM ANNIE 9798, NELLIE 8853, KILKEEL 9132, THIRST 11196, MOY 7549, FAIRBREESE 9210 AND 9884, BLACKBANK FROM ANNIEVALE DEPOT ON THE FARM ANNIE 9799, NELLIE 8853, KILKEEL 9132, THIRST 11196, MOY 7549, FAIRBREESE 9210 AND 9884, BLACKBANK 8715, GREENOCK 8818, SPRINGBOKLAAGTE 9666, DONKER 8455, SURREY 7936, SPOOKMILL 4273, NAAS 8776 CROSS MAGISTERIAL BOUNDARY OF NEWCASTLE AND PROCEED THROUGH KLIPBANK T943, BIRKENSTOCK 3733, PADDASCHOOL 9096, GROOTGELUK 8534, LEKKERWATER 3732, INVERNESS 8299 AND INTO OSIZWENI TOWNSHIP (MOUNTAIN VIEW 8770) VIA TOP RANK TO OSIZWENI DEPOT GATE. FROM OSIZWENI DEPOT GATE VIA MKHANYA STORE AND FOUR ROOMS UPTO THE JUNCTION WITH ROAD 483 ON THE FARM JAKKALSPAN 8775, TURN LEFT AND PROCEED ALONG NCADA 983 ONTO THE MAADDENI JUNCTION SITUATED ON THE FARM SHUTTLEWORTH 9504, TURN RIGHT AND PROCEED ALONG HADADENI JUNCTION SITUATED ON THE FARM SHUTTLEWORTH 9504, TURN RIGHT AND PROCEED ALONG ALONG TO THE JUNCTION WITH ROAD 483, TURN RIGHT AND PROCEED ALONG ONE AND FUR MAGADENI HOSPITAL, MADADENI CHECKERS, SECTION ONE AND KWAZULU POLICE STATION AND UPTO THE JUNCTION WITH ROAD 483, TURN RIGHT AND PROCEED ALONG THE JUNCTION WITH ROAD 410, TURN RIGHT AND PROCEED ALONG AND JOIN PROVINCIAL ROAD 483, TURN RIGHT AND PROCEED ALONG CHARLESTOWN CROSS THE MAGISTERIAL BOUNDARY OF VOLKSRUST, AND THE BORDER OF TRANSVAAL AND NATAL PROCED INTO VOLKSRUST ALONG LAINGSNEK ROAD, TURN LEFT INTO JOUBERT STREET, RIGHT INTO DAN PIENAAR STREET WHICH THEN BECOMES PROVINCIAL ROAD 4 (R23) CONTINUE ALONG PAST PERDEKOP THROUGH MAGISTERIAL DISTRICT OF STANDERTON AND PROCEED INTO STANDERTON ALONG BOTHA STREET, RIGHT INTO VOLKSRUST ALONG BARGER STREET. TURN RIGHT INTO VOLKSRUST ALONG BURGER STREET, RIGHT INTO VOMBARD STREET, RIGHT INTO VOLKSRUST ALONG BURGER STREET, TURN RIGHT INTO VOLKSRUST ALONG BURGER STREET. THE BUS TERMINUS, CONTINUE FROM THE BUS TERMINUS ALONG BOTHAS STREET, RIGHT INTO VOLKSRUST ALONG BURGER STREET. TURN RIGHT INTO VOLKSRUST ALONG BURGER STREET. TURN RIGHT INTO VOLKSRUST ALONG BURGER STREET. TURN RIGHT INTO VOLKSRUST ALONG PAST PERDEKOP THROUGH MAGISTERIAL DISTRICT OF STANDERTON AND PROCEED INTO STANDERTON ALONG

ALONG BURGER STREET, JURN RIGHT INTO LOMBARD STREET, LEFT INTO PROVINCIAL MAIN ROAD NUMBER 4 (R23) AND PROCEED ALONG GREYLINGSTAD AND BALFOUR TO THE JUNCTION WITH THE N3, PROCEED INTO THE MAGISTERIAL DISTRICT OF HEIDELBERG ALONG ROAD R103 JOIN SCHOEMAN STREET, TURN LEFT AND PROCEED ALONG VOORTREKKER STREET TO THE HEIDELBERG BUS TERMINUS. FROM THE TERMINUS PROCEED ALONG VOORTREKKER STREET TO VILDEN STREET, TURN LEFT AND PROCEED TO POORTHIE ROAD, TURN LEFT AND PROCEED ALONG TO THE NIGEL ROAD R5, TURN RIGHT AND PROCEED ALONG TO THE N3 OFF-RAMP, TURN LEFT AND PROCEED ALONG VEREENIGING ROAD, TURN RIGHT INTO COMBRINK STREET PROCEED TO PUTCO BUS STATION. RETURN VIA THE SAME ROUTE TO VEREENIGING ROAD, TURN LEFT AND PROCEED TO HEIDELBERG ROAD (R103), TURN LEFT AND PROCEED ALONG VORTREKKER ROAD, RE-JOIN HEIDELBERG ROAD (R103) AND PROCEED TO HEIDELBERG ROAD IN THE MAGISTERIAL DISTRICT OF JUNCTION WITH VEREENIGING ROAD, TURN LEFT AND PROCEED TO HEIDELBERG ROAD (R103), TURN LEFT AND PROCEED ALONG VOORTREKKER ROAD, RE-JOIN HEIDELBERG ROAD (R103) AND PROCEED TO HEIDELBERG ROAD IN THE MAGISTERIAL DISTRICT OF JOHANNESBURG AND TURN RIGHT, PROCEED ALONG AND JOIN RUVEN ROAD AND PROCEED TO JUNCTION WITH MAIN REEF ROAD, TURN RIGHT AND PROCEED TO PLANTATIE ROAD, TURN RIGHT AND PROCEED TO SANDBERG ROAD, TURN RIGHT AND PROCEED TO DENVER HOSTEL. FROM DENVER HOSTEL PROCEED ALONG SANDVERG ROAD TO KRUGER STREET AND TURN RIGHT PROCEED TO MAIN REEF ROAD AND TURN RIGHT INTO END STREET AND JOIN SIEMERT ROAD PROCEED TO MOLHUTER'S MEN'S HOSTEL. PROCEED TO WOLHUTER STREET, TURN RIGHT AND PROCEED TO WOLHUTER'S MEN'S HOSTEL. PROCEED ALONG WOLHUTER STREET, TURN RIGHT AND PROCEED TO WOLHUTER'S MEN'S HOSTEL. PROCEED ALONG ROAD AND PROCEED TO MOSELY, TURN LEFT, NRO CRUCE TO TO MIN MAIN REEF FIND JEPPE STREET AND PROCEED ALONG SANDVERG ROAD TO KRUGER STREET, RIGHT INTO DURBAN STREET, TURN RIGHT INTO JEPPE STREET INTO SIMMONDS STREET, RIGHT INTO TRUMP STREET, LEFT INTO BOYSENS STREET JOIN KIMBERLEY ROAD (R29), JURN RIGHT INTO TRUMP STREET, LEFT INTO BOYS

RESTRICTION SUBJECT TO THE CONDITION: I) THAT NO INTERMEDIATE PASSENGERS MAY BE PICKED UP OR SET DOWN AT INTERMEDIATE STOPS BETWEEN NEWCASTLE AND STANDERTON ON FORWARD OR RETURN JOURNEYS

1) THAT NO INTERMEDIATE PASSENGERS MAY BE PICKED UP BETWEEN ALBERTON TERMINUS AND BARAGWANATH HOSPITAL ON THE FORWARD AND RETURN JOURNEYS.

RID TREIDING BOOK ALTO. ROUTE: 4 NQUTU – BARAGWANATH FROM THE BUS RANK AT NQUTU VIA BLOODRIVER, UTRECHT, VOLKSRUST, STANDERTON, HEIDELBERG TO THE PUTCO BUS STATION, AT BARAGWANATH HOSPITAL, JOHANNESBURG AND RETURN



Transport Province of KwaZulu-Natal

## GAZETTE LGKZNG39-2020-JAN

**REGION: ALL** 

ROUTE DESCRIPTION: FROM THE BUS RANK AT NQUTU TURN RIGHT INTO ROAD 54 TO THE JUNCTION OF ROAD R33. THIS ROAD THEN BECOMES THE R34, CONTINUE WITH ROUTE DESCRIPTION: FROM THE BUS RANK AT NQUTU TURN RIGHT INTO ROAD 54 TO THE JUNCTION OF ROAD R33. THIS ROAD THEN BECOMES THE R34, CONTINUE WITH THIS ROAD PAST UTRECHT UNTIL YOU REACH THE JUNCTION OF ROAD R23. TURN RIGHT INTO ROAD R23 AND CONTINUE ALONG THROUGH CHARLESTOWN CROSS THE MAGISTERIAL BOUNDARY OF VOLKSRUST AND THE BORDER OF TRANSVAAL AND NATAL. PROCEED INTO VOLKSRUST ALONG LAINGSNEK ROAD, TURN LEFT INTO JOUBERT STREET, RIGHT INTO DAN PIENAARS STREET WHICH THEN BECOMES PROVINCIAL ROAD 4 (R23) CONTINUE ALONG PAST PERDEKOP THROUGH MAGISTERIAL DISTRICT OF STANDERTON AND PROCEED INTO STANDERTON ALONG BOTHA STREET, LEFT ALONG HANDEL STREET, RIGHT INTO VRY STREET, RIGHT INTO BURGER STREET TO THE BUS TERMINUS CONTINUE FROM THE BUS TERMINUS CONTINUE ALONG ROAD TURN RIGHT INTO LOMBARD STREET, LEFT INTO PROVINCIAL MAIN ROAD NUMBER 4 (R23) AND PROCEED ALONG THROUGH THE MAGISTERIAL DISTRICTS OF GREYLINGSTAD AND BALFOUR TO THE JUNCTION WITH THE N3. PROCEED INTO THE MAGISTERIAL DISTRICT OF HEIDELBERG ALONG ROAD RID3 JOIN SCHOEMAN STREET, TURN LEFT AND PROCEED ALONG VOORTREKKER STREET TO THE HEIDELBERG BUS TERMINUS, FROM THE TERMINUS PROCEED ALONG VOORTREKKER STREET TO VILJOEN STREET TURN LEFT AND PROCEED ALONG VOORTREKKER STREET TO THE HEIDELBERG ALONG VEREENIGING ROAD, TURN RIGHT INTO COMBRINK STREET PROCEED TO PUTCO BUS STATION. RETURN VIA THE SAME ROUTE TO VEREBINGING ROAD INTH VEREENIGING ROAD IN THE MAGISTERIAL DISTRICT OF ALBERTON, TURN LEFT AND PROCEED ALONG VEREENIGING ROAD, TURN RIGHT INTO COMBRINK STREET PROCEED TO PUTCO BUS STATION. RETURN VIA THE SAME ROUTE TO VEREBINGING ROAD TURN LEFT AND PROCEED TO JUNCTION WITH MAIN REEF ROAD, TURN LEFT AND PROCEED ALONG VEREENIGING ROAD, TURN RIGHT INTO COMBRINK STREET PROCEED TO JUNCTION WITH MAIN REEF ROAD, TURN RIGHT AND PROCEED ALONG VEREENIGING ROAD (R103) AND PROCEED TO VUCKERS ROAD IN THE MAGISTERIAL DISTRICT OF JOHANNESBURG AND TURN RIGHT, MAD PROCEED TO SANDBERG ROAD, TURN RIGHT AND PROCEED TO MAIN REEF ROAD, TURN RIGHT AND PROCEED ALONG W

HOSTEL. FROM WOLHUTER MEN'S HOSTEL RETURN TO NOUTU ALONG THE SAME ROUTE DESCRIBED IN (I) ABOVE IN REVERSE

#### RESTRICTION

THAT NO PASSENGER BE PICKED UP OR SET DOWN AT ANY POINT OTHER THAN NOUTU, BLOODRIVIER AND THE TERMINUS IN JOHANNESBURG. ROUTE: 5 UI UNDI TO BARAGEWANATH

FORWARD JOURNEY

DEPART ULUNDI BUS TERMINUS (DISTRICT OF MAHLABATHINI) AND TURN LEFT INTO ROAD 52, CONTINUE ALONG ROAD 53 TO ITS JUNCTION WITH ROAD 47, AT THIS JUNCTION TURN RIGHT AND CONTINUE ALONG THIS ROAD UNTIL YOU REACH THE TURN OFF TO ROAD 463, TURN LEFT INTO ROAD 463 AND PROCEED TO MONDIO, AT MONDLO TURN RIGHT INTO ROAD 223 AND PROCEED TO THE INTERSECTION OF ROAD 223 AND PROCEED TO THE INTERSECTION OF ROAD 54, TURN RIGHT INTO ROAD 54, CONTINUE WITH ROAD 54 UNTIL IT BECOMES ROAD 41, FOLLOW ROAD 41 UNTIL IT BECOMES ROAD 37, FOLLOW THIS ROAD TO THE JUNCTION OF ROAD 1, TURN RIGHT INTO ROAD 1 AND FOLLOW THIS ROAD UNTIL YOU REACH VOLKSRUST

VOLKSRUST. PROCEED INTO VOLKSRUST ALONG LAINGSNEK ROAD, TURN LEFT INTO JOUBERT STREET, RIGHT INTO DAN PIENAAR STREET WHICH THEN BECOMES PROVINCIAL ROAD 4 (R23) CONTINUE ALONG PAST PERDEKOP THROUGH MAGISTERIAL DISTRICT OF STANDERTON AND PROCEED INTO STANDERTON ALONG BOTHA STREET, LEFT ALONG HANDEL STREET, RIGHT INTO VRY STREET, RIGHT INTO BURGER STREET TO THE BUS TERMINUS, CONTINUE FROM THE BUS TERMINUS ALONG BURGER STREET, TURN RIGHT INTO VANDERTET, LEFT INTO PROVINCIAL MAIN ROAD NUMBER 4 (R23) AND PROCEED ALONG THROUGH THE MAGISTERIAL DISTRICTS OF GREYLINGSTAD AND BALFOUR TO THE JUNCTION WITH THE N3, PROCEED INTO THE MAGISTERIAL DISTRICT OF. HEIDELBERG ALONG ROAD R103 JOIN SCHOEMAN STREET, TURN LEFT AND PROCEED ALONG VOORTREKKER STREET TO THE HEIDELBERG BUS TERMINUS. FROM THE TERMINUS PROCEED ALONG VOORTREKKER STREET TO VILJOEN STREET TURN LEFT AND PROCEED ALONG TO POOPT ROAD. TURN LEFT AND PROCEED ALONG TO THE NIGHT AND PROCEED ALONG TO THE VIDEN LEFT AND PROCEED TO THE HEIDELBERG BUS TERMINUS. FROM THE TERMINUS PROCEED ALONG VOORTREKKER STREET TO VILJOEN STREET TURN LEFT AND PROCEED ALONG DOOT THE MAD PROCEED ALONG TO THE NIGHT AND PROCEED ALONG TO THE NIGHT AND PROCEED ALONG TO NIGHT AND PROCEED ALONG TO THE NIGHT AND PROCEED ALONG TO THE NIGHT AND PROCEED ALONG TO NIGHT AND PROCEED ALONG TO THE NIGHT AND PROCEED ALONG TO NIGHT AND PROCEED ALONG TO THE NIGHT TURN LEFT AND PROCEED TO POORT ROAD, TURN LEFT AND PROCEED ALONG TO THE NIGEL ROAD R51, TURN RIGHT AND PROCEED ALONG TO THE N3 OFF RAMP, TURN LEFT AND JOIN THE N3. PROCEED ALONG THE N3 TO THE JUNCTION WITH VEREENIGING ROAD IN THE MAGISTERIAL DISTRICT OF ALBERTON, TURN LEFT AND PROCEED

ALONG VEREENIGING ROAD, TURN RIGHT INTO COMBRINK STREET PROCEED TO PUTCO BUS STATION. RETURN VIA THE SAME ROUTE TO VEREENIGING ROAD, TURN LEFT AND PROCEED TO HEIDELBERG ROAD (R103), TURN LEFT AND PROCEED ALONG VOORTREKKER ROAD, RE-JOIN HEIDELBERG ROAD (R103) AND PROCEED ALONG TO VICKERS ROAD IN THE MAGISTERIAL DISTRICT OF JOHANNESBURG AND TURN RIGHT,

VEIGENBERG ROAD (R103) AND PROCEED ALONG TO VICKER'S ROAD IN THE MAGISTERIAL DISTRICT OF JOHANNESBURG AND TURN RIGHT, PROCEED ALONG AND JOIN RUVEN ROAD AND PROCEED TO JUNCTION WITH MAIN REEF ROAD, TURN RIGHT AND PROCEED TO PLANTASIE ROAD, TURN RIGHT AND PROCEED TO SANDBERG ROAD, TURN RIGHT AND PROCEED TO DENVER HOSTEL. FROM DENVER HOSTEL PROCEED ALONG SANDBERG ROAD TO KRUGER STREET AND TURN RIGHT PROCEED TO MAIN REEF ROAD, TURN RIGHT AND PROCEED TO WOLHUTER STREET, TURN LEFT AND PROCEED TO WOLHUTER MEN'S HOSTEL. PROCEED ALONG WOLHUTER STREET TUM RIGHT AND JOIN CITY AND SUBURBAN ROAD, TURN LEFT INTO DURBAN STREET, TURN RIGHT INTO END STREET AND JOIN SIEMERT ROAD PROCEED TO MOSELY, TURN LEFT, PROCEED TO END STREET, TUN RIGHT, TURN LEFT INTO JEPPE STREET, LEFT INTO SIMMONDS STREET, RIGHT INTO TROMP STREET, LEFT INTO BOOYSENS JOIN KIMBERLEY ROAD (R29), TURN RIGHT INTO POTCHEFSTROOM ROAD AND PROCEED TO PUTCO BUS STATION AT BARAGWANATH HOSPITAL. FROM BARAGWANNTH HOSPITAL TERMINAL POINT WHICH IS SIJUNCTION WITH MAGISTERIAL DISTRICT OF JOHANNESBURG, TURN LEFT AND CONTINUE ALONG THE OLD POTCHEFSTROOM ROAD TO ITS JUNCTION WITH RODEPOORT ROAD, AT THIS JUNCTION TURN RIGHT AND CONTINUE ALONG DOBSONVILLE ROAD TO ITS JUNCTION WITH MAIN REEF ROAD (R41) AT THIS JUNCTION TURN RIGHT AND CONTINUE ALONG ROODERPOORT ROAD BEARING LEFT INTO IKWEYI DRIVE, CONTINUE ALONG IKWEYI DRIVE WHICH BECOMES DOBSONVILLE ROAD, CONTINUE ALONG DOBSONVILLE ROAD TO ITS JUNCTION WITH MAIN REEF ROAD (R41) WHICH BECOMES DOBSONVILLE ROAD, CONTINUE ALONG DOBSONVILLE ROAD TO ITS JUNCTION WITH MAIN REEF ROAD TURNING RIGHT INTO THE TERMINAL POINT SITUATED IN FRONT OF ROBINSONS EATING HOUSE, IN RANDFONTEIN WHICH IS SITUATED IN THE MAGISTERIAL DISTRICT OF RANDFONTEIN AD CONTINUE ALONG ROAD ROAD TO FORDING SANDFONTEIN ROAD, CONTINUE ALONG RANDFONTEIN ROAD TURNING RIGHT INTO THE TERMINAL POINT SITUATED IN FRONT OF ROBINSONS EATING HOUSE, IN RANDFONTEIN WHICH IS SITUATED IN THE MAGISTERIAL DISTRICT OF RANDFONTEIN. THE RETURN JOURNEY WILL BE UNDERTAKEN IN THE REVERS

RESTRICTION

ON THE FORWARD JOURNEY TO BARAGWANATH HOSPITAL AND RANDFONTEIN NO PASSENGERS WILL BE PICKED UP IN THE MAGISTERIAL DISTRICT OF ALBERTON AND/OR AT LERATONG HOSPITAL. ON THE RETURN JOURNEY FROM RANDFONTEIN AND BARAGWANATH HOSPITAL NO PASSENGERS WILL BE SET DOWN AT LERATONG HOSPITAL OR IN THE MAGISTERIAL DISTRICT OF ALBERTON.

ROUTE 6

PASSENGERS AND THEIR PERSONAL EFFECTS: FROM: EZAKHENI TO BARAGWANATH HOSPITAL / RANDFONTEIN AND RETURN ROUTE DESCRIPTION

ROUTE DESCRIPTION FROM THE EZAKHENI SECTION D TERMINAL POINT SITUATED ON AN UNNAMED ROAD IN EZAKHENI TOWNSHIP CONTINUE ALONG THIS UNNAMED ROAD TO ITS JUNCTION WITH UNNAMED ROAD, AT THIS JUNCTION TURN LEFT AND CONTINUE ALONG THIS UNNAMED ROAD TO ITS JUNCTION WITH AN UNNAMED ROAD, AT THIS JUNCTION TURN RIGHT AND CONTINUE ALONG THIS UNNAMED ROAD WHICH ON LEAVING EZAKHENI TOWNSHIP BECOMES ROAD 538, CONTINUE ALONG ROAD 538 TO ITS JUNCTION WITH ROAD 32, AT THIS JUNCTION TURN LEFT AND CONTINUE ALONG ROAD 32 TO ITS JUNCTION WITH ROAD 1 AT THIS JUNCTION TURN LEFT AND CONTINUE ALONG ROAD 1 WHICH ON LEAVING EZAKHENI TOWNSHIP BECOMES ROAD 538, CONTINUE ALONG ROAD 538 TO ITS JUNCTION WITH ROAD 32, AT THIS JUNCTION TURN LEFT AND CONTINUE ALONG ROAD 32 TO ITS JUNCTION WITH ROAD 1 AT THIS JUNCTION TURN LEFT AND CONTINUE ALONG ROAD 1 WHICH BECOMES NEWCASTLE ROAD, CONTINUE ALONG NEWCASTLE ROAD TO ITS JUNCTION WITH WILLIS ROAD AT THIS JUNCTION TURN LEFT AND CONTINUE ALONG WILLS ROAD TO ITS JUNCTION WITH ILLING ROAD AT THIS JUNCTION TURN RIGHT AND CONTINUE ALONG ILLING ROAD 1 SUNCTION WITH ALEXANDRA JUNCTION TURN RIGHT AND CONTINUE ALONG ALFRED STREET TO ITS JUNCTION WITH CONSHAW STREET, AT THIS JUNCTION TURN LEFT AND CONTINUE ALONG CROWSHAW STREET WHICH BECOMES LYELL STREET, CONTINUE ALONG LYELL STREET TO ITS JUNCTION WITH ALEXANDRA STREET, AT THIS JUNCTION TURN LEFT AND CONTINUE ALONG ALEXANDRA STREET TO THE ALEXANDRA STREET TERMINAL POINT RETURN ALONG ALXANDRA STREET TO ITS JUNCTION WITH LYELL STREET TO THIS JUNCTION TURN LEFT AND CONTINUE ALONG ALXANDRA STREET TO THS JUNCTION TURN LEFT AND CONTINUE ALONG ALXANDRA STREET TO THS JUNCTION TURN LEFT AND CONTINUE ALONG STREET TO HEAL ALXANDRA STREET TERMINAL POINT RETURN ALONG ALXANDRA STREET TO THS JUNCTION WITH LYELL STREET, AT THIS JUNCTION TURN LEFT AND CONTINUE ALONG LYELL STREET TO ITS JUNCTION WITH KING STREET, AT THIS JUNCTION TURN RIGHT AND CONTINUE ALONG KING STREET WHICH BECOMES POORT



Transport Province of KwaZulu-Natal

## GAZETTE LGKZNG39-2020-JAN

**REGION: ALL** 

ROAD, CONTINUE ALONG POORT ROAD, WHICH BECOMES HARRISMITH ROAD (R103), CONTINUE ALONG HARRISMITH ROAD (R103) TO ITS JUNCTION WITH KING STREET, AT THIS JUNCTION TURN RIGHT AND CONTINUE ALONG KING STREET WHICH BECOMES POORT ROAD, CONTINUE ALONG POORT ROAD, WHICH BECOMES HARRISMITH ROAD (R103) CONTINUE ALONG HARRISMITH ROAD (R103) TO ITS JUNCTION WITH THE N3, AT THIS WITH THE RAIN REFT AT THIS JUNCTION TURN RIGHT AND CONTINUE ALONG KING STREET WHICH BECOMES POORT ROAD, CONTINUE ALONG HARRISMITH ROAD (R103) TO ITS JUNCTION WITH THE N3, AT THIS JUNCTION BEAR LEFT AND CONTINUE ALONG THE N3 BEARING LEFT INTO MCKECHNIE STREET HARRISMITH (MAGISTERIAL DISTRICT OF HARRISMITH) POINT. FROM THE HARRISMITH TERMINAL POINT RETURN ALONG MCKECHNIE STREET BEARING LEFT INTO THE N3, CONTINUE ALONG THE N3 BEARING LEFT INTO MCKECHNIE STREET BEARING LEFT INTO THE N3, CONTINUE ALONG THE N3 TO ITS JUNCTION WITH THE N3, AT THE DALFOUR INTERCHANGE, AT THIS JUNCTION BEAR LEFT AND CONTINUE ALONG THE R103 TO ITS JUNCTION WITH THE N3, AT THE OLD BARN INTERCHANGE AT THIS JUNCTION BEAR RIGHT ONTO THE N3 AND CONTINUE ALONG THE N3 TO ITS JUNCTION WITH THE N3, AT THIS JUNCTION BEAR RIGHT ONTO THE N3 AND CONTINUE ALONG THE N3 TO ITS JUNCTION WITH THE M2, AT THIS JUNCTION BEAR RIGHT AND CONTINUE ALONG THE R103 TO ITS JUNCTION BEAR LEFT AND CONTINUE ALONG THE BENROSE GLIDE OFF TO ITS JUNCTION WITH RUVEN ROAD, AT THIS JUNCTION TURN RIGHT AND CONTINUE ALONG RUVEN ROAD TO ITS JUNCTION WITH BUTCHION WITH RUVEN ROAD, AT THIS JUNCTION TURN RIGHT AND CONTINUE ALONG BEAR LEFT AND CONTINUE ALONG WOLHUTER STREET TO ITS JUNCTION WITH WOLHUTER STREET, AT THIS JUNCTION BEAR LEFT AND CONTINUE ALONG BEAR LEFT AND CONTINUE ALONG BUD STREET, TO ITS JUNCTION TURN RIGHT AND CONTINUE ALONG BEAR RIGHT AND CONTINUE ALONG BUD STREET, AT THIS JUNCTION WITH SIEMERT ROAD, AT THIS JUNCTION WITH HEND STREET, AT THIS JUNCTION TURN RIGHT AND CONTINUE ALONG BEAR LEFT AND CONTINUE ALONG MEANT AND CONTINUE ALONG STREET TO ITS JUNCTION WITH HEND STREET, AT THIS JUNCTION TURN RIGHT AND CONTINUE ALONG SUBSTREET TO ITS JUNCTION WITH HEND STREET, AT THIS JUNCTION TURN RIGHT AND CONTINUE ALONG SUBSTREET TO ITS JUNCTION WITH MOSLEY STREET, AT THIS JUNCTION WITH WANDERERS TREET TO ITS JUNCTION TURN RIGHT AND CONTINUE ALONG SUBSTREET TO ITS JUNCTION WITH HEND STREET TO ITS JUNCTION WITH HEND STREET, AT THIS JUNCTION TURN RIGHT AND CONTINUE ALONG SMIT S RETURN JOURNEY

FROM THE BARAGWANATH HOSPITAL TERMINAL POINT IN SOWETO TOWNSHIP JOHANNESBURG, CONTINUE ALONG THE OLD POTSHEFSTROOM ROAD TO ITS JUNCTION WITH THE ML, AT THIS JUNCTION TURN LEFT AND CONTINUE ALONG THE M1 TO ITS JUNCTION WITH THE BRAAMFONTEIN GLIDE OFF, AT THIS JUNCTION BEAR LEFT AND CONTINUE ALONG WITH THE BRAAMFONTEIN GLIDE OFF TO ITS JUNCTION WITH STREET, AT THIS JUNCTION TURN LEFT AND CONTINUE ALONG SMIT STREET TO ITS JUNCTION WITH KLEIN STREET AT THIS JUNCTION TURN RIGHT AND CONTINUE ALONG KLEIN STREET BEARING LEFT INTO THE NOORD STREET TERMINAL POINT, FROM THE NOORD STREET TERMINAL POINT CONTINUE ALONG MUCH THE TERMINAL POINT TO ITS JUNCTION WITH WIST STREET BUS LANE AT THIS JUNCTION TURN RIGHT AND CONTINUE ALONG WITH STREET BUS LANE TO ITS JUNCTION WITH THIST STREET BUS LANE AT THIS JUNCTION TURN RIGHT AND CONTINUE ALONG FUEL STREET, AT THIS JUNCTION WITH PLEIN STEET, AT THIS JUNCTION TURN RIGHT AND CONTINUE ALONG PLEIN STREET TO ITS JUNCTION.WITH EDITH CAVELL STREET, AT THIS JUNCTION TURN RIGHT AND CONTINUE ALONG PLEIN STREET TO ITS JUNCTION.WITH EDITH CAVELL STREET, AT THIS JUNCTION TURN RIGHT AND CONTINUE ALONG PLEIN STREET TO ITS JUNCTION TURN LEFT AND CONTINUE ALONG BREE STREET TO ITS JUNCTION WITH ROUS STREET, AT THIS JUNCTION TURN LEFT AND CONTINUE ALONG END STREET TO ITS JUNCTION WITH ROCKEY STREET AT THIS JUNCTION TURN RIGHT AND CONTINUE ALONG ROCKEY STREET TO ITS JUNCTION TURN LEFT AND CONTINUE ALONG BREE STREET, AT THIS JUNCTION TURN RIGHT AND CONTINUE ALONG ROCKEY STREET TO ITS JUNCTION TURN LEFT AND CONTINUE ALONG BRACKEY STREET TO ITS JUNCTION WITH PAGE AND SHORE STREET, AT THIS JUNCTION TURN RIGHT AND CONTINUE ALONG BRAE STREET TO ITS JUNCTION TURN RIGHT AND CONTINUE ALONG BETTY STREET, AT THIS JUNCTION TURN RIGHT AND CONTINUE ALONG BRAE STREET, AT THIS JUNCTION TURN RIGHT AND CONTINUE ALONG BETTY STREET TO ITS JUNCTION TURN RIGHT AND CONTINUE ALONG BAGE STREET TO ITS JUNCTION WITH MARKET STREET, AT THIS JUNCTION TURN LEFT AND CONTINUE ALONG MARKET STREET TO ITS JUNCTION WITH BETTY STREET, AT FROM THE BARAGWANATH HOSPITAL TERMINAL POINT IN SOWETO TOWNSHIP JOHANNESBURG, CONTINUE ALONG THE OLD POTSHEESTROOM THE R103, FROM THIS POINT THE RETURN JOURNEY WILL BE UNDERTAKEN IN THE REVERSE DIRECTION OF THE FORWARD JOURNEY. ALTERNATIVELY ROUTES TO BE PRESCRIBED BY THE RELEVANT LOCAL AUTHORITY.

SUBJECT TO THE CONDITION:

A. THAT PASSENGERS SHALL ONLY BE PICKED UP AND SET DOWN ACCORDING TO THE TIMETABLE AND B. THAT THIS TRANSPORTATION SHALL ONLY BE CONDUCTED BY MEANS OF A SINGLE DECKER BUS WITH A SEATING CAPACITY OF NOT LESS THAN 60 (SIXTY) PASSENGERS ROUTE: 6(A)

PASSENGERS AND THEIR PERSONAL EFFECTS:

ROUTE: EZAKHENI TO BARAGWANATH / RANDFONTEIN AND RETURN ROUTE DESCRIPTION

FROM THE EZAKHENI SECTION D TERMINAL POINT SITUATED ON AN UNNAMED ROAD IN EZKHENI TOWNSHIP CONTINUE ALONG THIS UNNAMED FROM THE EZAKHENI SECTION D TERMINAL POINT SITUATED ON AN UNNAMED ROAD IN EXHENI TOWISHIP CONTINUE ALONG THIS UNNAMED ROAD TO ITS JUNCTION WITH AN UNNAMED ROAD. AT THIS JUNCTION TURN LEFT AND CONTINUE ALONG ATT THIS JUNCTION TURN RIGHT AND CONTINUE ALONG THIS UNNAMED ROAD. AT THIS JUNCTION TURN LEFT AND CONTINUE ALONG ADS 38, CONTINUE ALONG THIS UNNAMED ROAD TO ITS JUNCTION WITH UNNAMED ROAD. AT THIS JUNCTION TURN LEAT MD CONTINUE ALONG THIS UNNAMED ROAD 338, CONTINUE ALONG THIS UNNCTION WITH ROAD 1. AT THIS JUNCTION TURN LEFT AND CONTINUE ALONG THIS UNNCTION WITH ROAD 1. AT THIS JUNCTION TURN RIGHT AND CONTINUE ALONG RUDE THE ALEXADD CONTINUE ALONG WILLIS ROAD TO ITS JUNCTION WITH ROAD 1. AT THIS JUNCTION TURN RIGHT AND CONTINUE ALONG ILLING ROAD TO ITS JUNCTION WITH ALEXADD AS THEET. AND CONTINUE ALONG ALEXANDRA STREET WHICH BECOMES STREET TO ITS JUNCTION WITH CROWSHAW STREET, AT HIS JUNCTION WITH ALEXADDA STREET. THIS JUNCTION WITH ALEXADD AS TREET THICH BECOMES ADD CONTINUE ALONG ILLING ROAD TO ITS JUNCTION WITH ALEXADDA STREET. AT THIS JUNCTION WITH ALEXADDA STREET THICH BECOMES ROAD TO STUDIE ALONG ALEXANDRA STREET TO THE ALEXADDRA STREET TO THE JUNCTION WITH ALEXADDAS STREET TO THE ALEXADDRA STREET TO THE SUNCTION TURN LEAD STREET AND CONTINUE ALONG ALEXANDRA STREET TO THE SUNCTION TURN LEAD STREET AND CONTINUE ALONG ALEXANDRA STREET TO THE ALEXADDRA STREET TO THE ALEXADDRA STREET TO THE SUNCTION TURN LEAD STAR SUNCTION THE SUNCTION THE SUNCTION THE SUNCTION THE SUNCTION THE ALEXADDRA STREET TO THE ALEXADDRA STREET TO SUNCTION TURN LEAD STREET AND CONTINUE ALONG ALEXANDRA STREET TO THE ALEXADDRA STREET TO THE ALEXADDRA STREET TO THE SUNCTION THE SUNCTION THE SUNCTION THE SUNCTION THE SUNCTION THE ALEXADDRA STREET TO THE SUNCTION THE SUNCTION THE ALEXADDRA STREET TO THE SUNCTION THE SUNCTION T ROAD TO ITS JUNCTION WITH AN UNNAMED ROAD, AT THIS JUNCTION TURN LEFT AND CONTINUE ALONG THIS UNNAMED ROAD TO ITS JUNCTION WITH UNNAMED ROAD, AT THIS JUNCTION TURN RIGHT AND CONTINUE ALONG THIS UNNAMED ROAD, AT THIS JUNCTION TURN RIGHT AND



Transport

Province of KwaZulu-Natal

### GAZETTE LGKZNG39-2020-JAN

**REGION: ALL** 

CONTINUE ALONG DOBSONVILLE ROAD TO ITS JUNCTION WITH MAIN REEF ROAD (R41) AT THIS JUNCTION TURN LEFT AND CONTINUE ALONG MAIN REEF ROAD (R41) WHICH BECOMES RANDFONTEIN ROAD, CONTINUE ALONG RANDFONTEIN ROAD TURNING RIGHT INTO THE TERMINAL POINT SITUATED IN FRONT OF ROBINSONS EATING HOUSE, IN RANDFONTEIN WHICH IS SITUATED IN THE MAGISTERIAL DISTRICT OF RANDFONTEIN. ALTERNATIVELY ROUTES TO BE PRESCRIBED BY THE RELEVANT LOCAL AUTHORITY. SUBJECT TO THE CONDITION THAT NO INTERMEDIATE PASSENGERS BE PICKED UP OR SET DOWN BETWEEN BARAGWANATH AND LERATONG HOSPITAL ON BOTH THE FORWARD AND RETURN JOURNEY. BOTH POINTS INCLUSIVE

HOSPITAL ON BOTH THE FORWARD AND RETURN JOURNEY. BOTH POINTS INCLUSIVE FROM THE TERMINAL POINT SITUATED IN FRONT OF ROBINSONS EATING HOUSE IN RANDFONTEIN WHICH IS SITUATED IN THE MAGISTERIAL DISTRICT OF RANDFONTEIN TURN LEFT INTO RANDFONTEIN ROAD AND CONTINUE ALONG RANDFONTEIN ROAD WHICH BECOMES MAIN REEF ROAD (R41) CONTINUE ALONG MAIN REEF ROAD TO ITS JUNCTION WITH DOBSONVILLE ROAD, BAT THIS JUNCTION TURN RIGHT AND CONTINUE ALONG (R41) CONTINUE ALONG MAIN REEF ROAD TO ITS JUNCTION WITH DOBSONVILLE ROAD, BAT HIS JUNCTION TURN RIGHT AND CONTINUE ALONG (R41) CONTINUE ALONG MAIN REEF ROAD TO ITS JUNCTION WITH DOBSONVILLE ROAD, BAT WHICH BECOMES RODEPOORT ROAD. CONTINUE ALONG RODDEPOORT ROAD TO ITS JUNCTION WITH THE OLD POTCHEFSTROOM ROAD AT THIS JUNCTION TURN LEFT AND CONTINUE ALONG THE OLD POTCHEFSTROOM ROAD BEARING LEFT INTO THE BARAGWANATH HOSPITAL TERMINAL POINT SITUATED IN SUMCTION WITH HE MAGISTERIAL DISTRICT OF JOHANNESBURG, TRM RIGHT AND CONTINUE ALONG THE DLP POTCHEFSTROOM ROAD TO ITS JUNCTION WITH HE AGISTERIAL DISTRICT OF JOHANNESBURG, TURN RIGHT AND CONTINUE ALONG THE BRARGWANTH HOSPITAL TERMINAL POINT WHICH IS SITUATED IN THE MAGISTERIAL DISTRICT OF JOHANNESBURG, TURN RIGHT AND CONTINUE ALONG THE BRARGWANTH AGISTERIAL DISTRICT OF JOHANNESBURG, TURN RIGHT AND CONTINUE ALONG THE BRARGWANTH AGISTERIAL DISTRICT OF JOHANNESBURG, TURN RIGHT AND CONTINUE ALONG THE RANDFONTIEN GLIDE OFF OT ITS JUNCTION WITH BE AND FORTUNE ALONG RULE IN STREET TO CONTINUE ALONG THE CONTINUE ALONG THE RANAMFONTEIN GUIDE OFF OT ITS JUNCTION WITH BE AND FORTUNE ALONG RULE ONTINUE ALONG ROLONG THE BRARGWANTH HET THIS STREET BUS LANE TO THIS JUNCTION WITH FURD STREET, AT THIS JUNCTION WITH PILE STREET AT THIS JUNCTION TURN LEFT AND CONTINUE ALONG ROLONG BRUE STREET, AT THIS JUNCTION WITH PILE STREET, AT THIS JUNCTION TURN LEFT AND CONTINUE ALONG ROLONG BRUE STREET, AT THIS JUNCTION WITH FURD STREET, AT THIS JUNCTION WITH PILE STREET, AT THIS JUNCTION TURN LEFT AND CONTINUE ALONG BARE STREET TO ITS JUNCTION WITH PILE AND RETURN JOURNEY FROM THE TERMINAL POINT SITUATED IN FRONT OF ROBINSONS EATING HOUSE IN RANDFONTEIN WHICH IS SITUATED IN THE MAGISTERIAL AND CONTINUE ALONG THIS UNNAMED ROAD TO ITS JUNCTION WITH AN UNNAMED ROAD TO THE TERMINAL POINT SITUATED ON AN UNNAMED ROAD IN SECTION D

EZAKHENI TOWNSHIP (MAGISTERIAL DISTRICT OF KLIPRIVER)

ALTERNATIVELY ROUTES TO BE PRESCRIBED BY THE RELEVANT LOCAL AUTHORITY. SUBJECT TO THE CONDITION THAT NO INTERMEDIATE PASSENGERS BE PICKED UP OR SET DOWN BETWEEN BARAGWANATH AND LERATONG HOSPITAL ON BOTH THE FORWARD AND RETURN JOURNEY. BOTH POINTS INCLUSIVE

ROUTE 6(B) PASSENGERS AND PERSONAL EFFECTS:

FROM: EZAKHENI TO BARAGWANATH HOSPITAL / RANDFONTEIN AND RETURN ROUTE DESCRIPTION

FROM THE EZAKHENI SECTION D TERMINAL POINT SITUATED ON UNNAMED ROAD IN EZAKHENI TOWNSHIP CONTINUE ALONG THIS UNNAMED ROAD. AT THIS JUNCTION TINN LEFT AND CONTINUE ALONG THIS UNNAMED ROAD TO ITS JUNCTION WITH AN UNNAMED ROAD, AT THIS JUNCTION TURN LEFT AND CONTINUE ALONG THIS UNNAMED ROAD TO ITS JUNCTION TURN RIGHT AND CONTINUE ALONG THIS UNNAMED ROAD WHICH ON LEAVING EZAKHENI TOWNSHIP BECOMES ROAD 538, CONTINUE ALONG ROAD 538 TO ITS JUNCTION WITH ROAD 32, AT THIS JUNCTION TURN LEFT AND CONTINUE ALONG ROAD 538, CONTINUE ALONG ROAD 538, CONTINUE ALONG ROAD 538, CONTINUE ALONG ROAD 538, CONTINUE ALONG ROAD TO ITS JUNCTION TURN LEFT AND CONTINUE ALONG ROAD TO ITS JUNCTION TURN LEFT AND CONTINUE ALONG NULLIS ROAD, CONTINUE ALONG NUTH WILLIS ROAD, AT THIS JUNCTION TURN LEFT AND CONTINUE ALONG DTO ITS JUNCTION WITH AUDAD TO ITS JUNCTION TURN RIGHT AND CONTINUE ALONG ILLING ROAD TO ITS JUNCTION TURN RIGHT AND CONTINUE ALONG ILLING ROAD TO ITS JUNCTION TURN LEFT AND CONTINUE ALONG DTO ITS JUNCTION TURN LEFT AND CONTINUE ALONG ALFRED STREET TO ITS JUNCTION WITH ALFRED STREET AT THIS JUNCTION TURN RIGHT AND CONTINUE ALONG LYELL STREET, CONTINUE ALONG LYELL STREET, CONTINUE ALONG ALFRED STREET TO ITS JUNCTION TURN LEFT AND CONTINUE ALONG ALEXANDRA STREET TO ITS JUNCTION WITH ALEXANDRA STREET, AT THIS JUNCTION TURN LEFT AND CONTINUE ALONG CONTINUE ALONG ALEXANDRA STREET TO THE ALEXANDRA STREET TERMINAL POINT, FROM THE TERMINAL POINT, RETURN ALONG ALEXANDRA STREET TO THE ALEXANDRA STREET TERMINAL POINT, FROM THE TERMINAL POINT RETURN ALONG POORT ROAD, WHICH BECOMES HARRISMITH ROAD (R103), CONTINUE ALONG KING STREET AT THIS JUNCTION WITH THE AND CONTINUE ALONG FORT ROAD CONTINUE ALONG THE N3 BEARING LEFT INTO MERET MARISMITH ROAD (R103) TO ITS JUNCTION WITH THE R113, JUNCTION WITH THE ALONG THE N3 BEARING LEFT INTO THE HARRISMITH ROAD (N103) TO ITS JUNCTION WITH THE R103 AT THE SUNCTION STREET AT THIS JUNCTION WITH THE R103 AT THE SUNCTION REAL POINT, FROM THE THAND CONTINUE ALONG THE N3 BEARING LEFT INTO THE N3, CONTINUE ALO FROM THE EZAKHENI SECTION D TERMINAL POINT SITUATED ON UNNAMED ROAD IN EZAKHENI TOWNSHIP CONTINUE ALONG THIS UNNAMED ROAD

HARRISMITH TERMINAL POINT RETURN ALONG MCKECHNIE STREET BEARING LEFTINTO THE N3, CONTINUE ALONG THE N3 TO ITS JUNCTION WITH THE R103 AT THE BALFOUR INTERCHANGE. AT THIS JUNCTION BEAR LEFT AND CONTINUE ALONG THE R103 TO ITS JUNCTION WITH THE R23, AT THIS JUNCTION TURN LEFT AND CONTINUE ALONG THE N3 TO ITS JUNCTION WITH THE N3 AT THE OLD BARN INTERCHANGE, AT THIS JUNCTION BEAR RIGHT ONTO THE N3 AND CONTINUE ALONG THE N3 TO ITS JUNCTION WITH THE M2, AT THIS JUNCTION BEAR LEFT AND CONTINUE ALONG THE M2 TO ITS JUNCTION WITH THE BENROSE GLIDE OFF, AT THIS JUNCTION BEAR LEFT AND CONTINUE ALONG THE BENROSE GLIDE OFF TO ITS JUNCTION WITH THE BENROSE GLIDE OFF, AT THIS JUNCTION BEAR LEFT AND CONTINUE ALONG THE BENROSE GLIDE OFF TO ITS JUNCTION WITH THE BENROSE GLIDE OFF, AT THIS JUNCTION BEAR LEFT AND CONTINUE ALONG THE BENROSE GLIDE OFF TO ITS JUNCTION WITH THE BENROSE GLIDE OFF, AT THIS JUNCTION BEAR LEFT AND CONTINUE ALONG THE BENROSE GLIDE OFF TO ITS JUNCTION WITH RUVEN ROAD, AT THIS JUNCTION TURN RIGHT AND CONTINUE ALONG RUVEN ROAD TO ITS JUNCTION WITH THE MAIN REEF ROAD, AT THIS JUNCTION TURN LEFT AND CONTINUE ALONG MAIN REEF ROAD TO ITS JUNCTION WITH WOLHUTER STREET, AT THIS JUNCTION WITH SELET TO ITS JUNCTION WITH SELET STREET TO ITS JUNCTION BEAR RIGHT AND CONTINUE ALONG SIEMERT ROAD TO ITS JUNCTION TURN RIGHT AND CONTINUE ALONG END STREET, AT THIS JUNCTION TURN LEFT AND CONTINUE ALONG MOSELEY STREET TO ITS JUNCTION WITH END STREET, AT THIS JUNCTION TURN RIGHT AND CONTINUE ALONG BEND STREET TO ITS JUNCTION WITH SUBLEY STREET TO ITS JUNCTION WITH HE ALONG WADDERERS STREET. TO ITS JUNCTION WITH STREET, AT THIS JUNCTION TURN RIGHT AND CONTINUE ALONG SMIT STREET TO ITS JUNCTION WITH KLEIN STREET, AT THIS JUNCTION TURN RIGHT AND CONTINUE ALONG KLEIN STREET TURNING LEFT INTO THE NOORD STREET TERMINAL POINT, FROM THE NOORD STREET TERMINAL POINT CONTINUE ALONG KLEIN STREET TURNING LEFT INTO THE NOORD STREET TO ITS JUNCTION WITH THE WIST STREET BUS LANE TO ITS JUNCTION WITH HOULMARANS STREET, AT THIS JUNCTION TURN LEFT A



Transport Province of KwaZulu-Natal

## GAZETTE LGKZNG39-2020-JAN

**REGION: ALL** 

TERMINAL POINT WHICH IS SITUATED IN THE MAGISTERIAL DISTRICT OF JOHANNESBURG TURN RIGHT AND CONTINUE ALONG THE OLD TERMINAL POINT WHICH IS SITUATED IN THE MAGISTERIAL DISTRICT OF JOHANNESBURG TURN RIGHT AND CONTINUE ALONG THE OLD POTCHEFSTROOM ROAD TO ITS JUNCTION WITH RIFLE RAND ROAD, AT THIS JUNCTION TURN LEFT AND CONTINUE ALONG RIFLE RANGE ROAD AND CONTINUE ALONG BARAGWANATH ROAD TO ITS JUNCTION WITH MAIN REEF ROAD (R41) AT THIS JUNCTION TURN LEFT AND CONTINUE ALONG MAIN REEF ROAD (R41) WHICH BECOMES RANDFONTEIN ROAD, CONTINUE ALONG RANDFONTEIN ROAD TURNING RIGHT INTO THE TERMINAL POINT SITUATED IN FRONT OF ROBINSONS EATING HOUSE IN RANDFONTEIN WHICH IS SITUATED IN THE MAGISTERIAL DISTRICT OF RANDFONTEIN. ALTERNATIVELY ROUTE TO BE PRESCRIBED BY THE RELEVANT AUTHORITY SUBJECT TO THE CONDITION THAT NO INTERMEDIATE PASSENGERS BE PICKED UP OR SET DOWN BETWEEN BARAGWANATH AND LERATONG HOSPITAL ON BOTH FORWARD AND RETURN JOURNEY, BOTH POINTS INCLUSIVE.

ALTERNATIVELY ROUTE TO BE PRESCRIBED BY THE RELEVANT AUTHORITY SUBJECT TO THE CONDITION THAT NO INTERMEDIATE PASSENGERS BE PICKED UP OR SET DOWN BETWEEN BARAGWANATH AND LERATONG HOSPITAL ON BOTH FORWARD AND RETURN JOURNEY, BOTH POINTS INCLUSIVE. RETURN JOURNEY FROM THE TERMINAL POINT SITUATED IN FRONT OF ROBINSONS EATING HOUSE IN RANDFONTEIN WHICH IS SITUATED IN THE MAGISTERIAL DISTRICT RANDFONTEIN TURN LEFT INTO RANDFONTEIN ROAD AND CONTINUE ALONG RANDFONTEIN ROAD WHICH BECOMES MAIN REEF ROAD GRAGWANNATH ROAD TO THE JUNCTION WITH RELE RANGE ROAD. AT THIS JUNCTION TURN RICHT AND CONTINUE ALONG RELE RANCE ROAD TO ITS JUNCTION WITH HE OLD POTCHEFSTROOM ROAD AT THIS JUNCTION TURN RICHT AND CONTINUE ALONG RELE RANCE ROAD TO ITS JUNCTION WITH HE DARAGWANATH HOSPITAL TERMINAL POINT, SITUATED IN SOWENSHIP, JOHANNESBURG IN THE MAGISTERIAL DISTRICT OF JOHANNESBURG, FROM THE BARAGWANATH HOSPITAL TERMINAL POINT WHICH IS SITUATED IN THE MAGISTERIAL DISTRICT OF JOHANNESBURG, FROM THE BARAGWANATH HOSPITAL TERMINAL POINT WHICH IS JUNCTION WITH HE MAGISTERIAL DISTRICT OF JOHANNESBURG, FROM THE BARAGWANATH HOSPITAL TERMINAL POINT WHICH IS JUNCTION WITH HE MAGISTERIAL DISTRICT OF JOHANNESBURG, FROM THE BARAGWANATH HOSPITAL TERMINAL POINT WHICH IS JUNCTION WITH HE MAGISTERIAL DISTRICT OF JOHANNESBURG, FROM THE BARAGWANATH HOSPITAL TERMINAL POINT TO TO SUNCTION WITH HE MAGISTERIAL DISTRICT OF DIS JUNCTION WITH SMITS TREET TO ITS JUNCTION WITH HE MAGISTERIAL DISTRICT OF JOHANNESBURG, TURN RIGHT AND CONTINUE ALONG BTREET TERMINAL POINT CONTINUE THACUNG HEAL EFT AND CONTINUE ALONG THE BRAAMFONTEIN GLIDE OFF TO ITS JUNCTION WITH STREET TO ITS JUNCTION WITH HEAL STREET BUS LANE. TO ITS JUNCTION TURN RIGHT AND CONTINUE ALONG HEAL EFT AND CONTINUE ALONG THE BRAAMFONTEIN GLIDE OFF TA THIS JUNCTION TURN RIGHT AND CONTINUE ALONG CHEM TO TO SUJUCTION WITH HEAL STREET TO ITS JUNCTION TURN RIGHT AND CONTINUE ALONG THE RAAMFONTEIN GLIDE OFF AT THIS JUNCTION TURN RIGHT AND CONTINUE ALONG CHEM STREET EFANT HIS JUNCTION TURN RIGHT AND CONTINUE ALO AND CONTINUE ALONG LYELL STREET WHICH BECOMES CROWSHAW STREET CONTINUE ALONG CROWSHAW STREET TO ITS JUNCTION WITH ALFRED STREET, AT THIS JUNCTION TURN RIGHT AND CONTINUE ALONG ALFRED STREET TO ITS JUNCTION WITH ILLING ROAD, AT THIS JUNCTION TURN LEFT AND CONTINUE ALONG ILLING ROAD TO ITS JUNCTION WITH WILLIS ROAD AT THIS JUNCTION TURN LEFT AND CONTINUE ALONG WILLIS ROAD TO ITS JUNCTION WITH NEWCASTLE ROAD, AT THIS JUNCTION TURN RIGHT AND CONTINUE ALONG ROAD WHICH BECOMES ROAD 1 AND CONTINUE ALONG ROAD TO ITS JUNCTION WITH ROAD 32, AT THIS JUNCTION TURN RIGHT AND CONTINUE ALONG ROAD 32 LO ITS JUNCTION WITH ROAD 538, AT THIS JUNCTION TURN RIGHT AND CONTINUE ALONG ROAD 538 WHICH ON ENTERING EZAKHENI BECOMES AN UNNAMED ROAD CONTINUE ALONG THIS UNNAMED ROAD TO ITS JUNCTION WITH AN UNNAMED ROAD, AT THIS JUNCTION TURN RIGHT AND CONTINUE ALONG THIS UNNAMED ROAD TO ITS JUNCTION WITH AN UNNAMED ROAD, AT THIS JUNCTION TURN RIGHT AND CONTINUE ALONG THIS UNNAMED ROAD TO ITS JUNCTION WITH AN UNNAMED ROAD, AT THIS JUNCTION TURN RIGHT AND CONTINUE ALONG THE TERMINAL POINT SITUATED ON AN UNNAMED ROAD IN SECTION D EZAKHENI TOWNSHIP (MAGISTERIAL DISTRICT OF VI UDBUGED) 

TERNATIVELY ROUTES TO BE PRESCRIBED BY THE RELEVANT LOCAL AUTHORITY. SUBJECT TO THE CONDITION THAT NO INTERMEDIATE PASSENGERS BE PICKED UP OR SET DOWN BETWEEN BARAGWANATH AND LERATONG HOSPITAL ON BOTH THE FORWARD AND RETURN JOURNEY. BOTH POINTS INCLUSIVE.

	<b>transport</b> Department:         Transport         Province of KwaZulu-Natal		GAZETTE LGKZNG39-2020-JAN REGION: ALL		
1)	Application Number: APP0109252	2)	Gazette Number: LGKZNG39-2020-JAN		
3)	Applicant: M NGOBESE ID NO. 5301145396088 Association: NQUTHU DISTRICT PIONEERS TAXI ASSOC.	4)	Applicant Address: P.O. BOX 436 NQUTHU KWAZULU-NATAL 3135		
5)	Existing Licence Holder: NOT APPLICABLE ID NO. NOT APPLICABLE	6)	Existing Licence Holder Address: NOT APPLICABLE		
7)	Type of application: ADD AUTHORISATIONS/ROUTES	8)	Operating Licence Number: LGKZN0203000756		
9)	Vehicle Type: MINIBUS	10)	1 X 15 (SEATED) + 0 (STANDING)		
11)	Region: UMZINYATHI				
12.1	2207GY1205GJ10047654 - NQUTU TO JOHANNESBURG FROM NQUTHU TAXI RANK R66 PROCEED TO MNYANDU CROSSING TURN LEFT TO R33/R68 BYPASS DUNDEE ALONG VICTORIA STREET, INTO KAREL LANDMAN, JOINING R68, RIGHT INTO AND LONG N11, BY PASS NEWCASTLE AND PROCEEDING THROUGH VOLKRUST ALONG JOUBERT STREET INTO DAN PIENAAR STREET (R543) INTO AND ALONG R23 TO STANDERTON,PASSING THROUGH STANDERTON, ALONG BOTHA STREET, LOMBARD STREET, KROG STREET INTO R23 BY PASSING GREYLINGSTAD AND BALFOUR TOWARDS HEIDELBERG, TURN RIGHT INTO N3, PROCEED DIRECT INTO VOSLOORUS TAXI RANK AND PROCEED INTO AND ALONG N17 TO GERMISTON TAXI RANK, OFF LOADING ONLY AND PROCEED DIRECT TO M2 INTO AND ALONG N12, PEASE ROAD INTO BARA CITY TAXI RANK AND RETURN INTO NQUTHU ALONG THE FORWARD ROUTE IN REVERSE.				
12.2	2207GY2206KU10047656 - NQUTU TO DURBAN FROM NQUTHU TAXI RANK INTO AND ALONG R68 TO BABANANGO, RIGHT INTO R34, PASSING THROUGH MELMOTH, RIGHT INTO R66 PASSING THROUGH ESHOWE, PROCEED ALONG R66, RIGHT INTO R102 TO NGINGINDLOVU AND PROCEED TO STANGER ALONG R102, PASSING THROUGH STANGER AND TO N2, RIGHT INTO R1020/N2 AND PROCEED DIRECT TO DURBAN INTO R102 INTO UMNGENI ROAD (R102) SETTING DOWN AT DURBAN STATION AND PROCEED ALONG UMNGENI ROAD INTO SOLDIERS WAY, RIGHT INTO LEOPOLD STREET, LEFT INTO MARKET STREET, RIGHT INTO SMITH STREET, RIGHT INTO WARWICK AVENUE, INTO UNIVERSITY AVENUE TAXI RANK AND RETURN ALONG WARWICK AVENUE, RIGHT INTO ALICE STREET, LEFT INTO ALBERT STREET. RIGHT INTO UMNGENI ROAD AND RETURN TO NQUTHU ALONG THE FORWARD ROUTE IN REVERSE.				
12.3	2207GY2207GY00047657 - NQUTU TO EMPANGENI FROM NQUTHU TAXI RANK ALONG THE SAME ROUTE AS IN 3ABO R34,WHICH BECOMES MAIN ROAD AND PROCEED DIRECT TO EM				
12.4	2207GY2207BP10047658 - NQUTHU TO DUNDEE				
	FROM NOUTHU TAXI RANK, INTO P36/2 INTO R68, LEFT INTO R33 RETURN TO NOUTHU ALONG THE FORWARD ROUTE IN REVERSE		REET, RIGHT INTO SMITH STREET INTO DUNDEE TAXI RANK AND		
12.5	2207GY2207J510047659 - NQUTU TO NONDWENI FROM NQUTHU TAXI RANK TO NONDWENI TAXI RANK ALONG MAI UP AND SETTING DOWN PASSENGERS EN ROUTE.	IN ROAD (P36-2 AM	ID RETURN ALONG THE FORWARD ROUTE IN REVERSE.(PICKING		
12.6	2207J52207J500047660 - NONDWENI TO VRYHEID FROM NONDWENI INTO ALONG P63-2,LEFT INTO R48(P59-4) AND I R34 AND PROCEED INTO AND ALONG EAST STREET,LEFT INTO C FORWARD ROUTE IN RESERVE.	PROCEED TO MON HURCH STREET A	NDLO - VRYHEID ROAD CROSSING WHICH IS R17, TURN LEFT INTO ND TURN LEFT INTO VRYHEID TAXI RANK AND RETURN ALONG		
12.7	2207GY2202BQ10047668 - NQUTU TO NEWCASTLE FROM NQUTHU TAXI RANK INTO AND ALONG INTO AND ALONG P NEWCASTLE,INTO ALLEN STREET AT THE LAST ROBOT TURN LEF FORWARD ROUTE IN REVERSE.	2207GY2202BQ10047668 - NQUTU TO NEWCASTLE FROM NQUTHU TAXI RANK INTO AND ALONG INTO AND ALONG P54 TO BLOOD RIVER,INTO R34(P41),INTO R37,LEFT INTO N11 AND PROCEED TO NEWCASTLE,INTO ALLEN STREET AT THE LAST ROBOT TURN LEFT AND RIGHT TO NEWCASTLE TAXI RANK RETURN TO NQUTHU ALONG THE			
12.8	2207GY2207J510047669 - NQUTHU TO EMONDLO FROM NQUTHU TO EMONDLO TAXI RANK ALONG P54,TURN OFF A ROUTE AND RETURN ALONG THE FORWARD ROUTE IN REVERSE		DSSING WHICH BECOMES R9 PICKING UP AND DROPPING OFF EN		
12.9	2207GY2207J510047671 - NQUTHU TO VRYHEID				
	FROM NOUTHU INTO AND ALONG P54,TURN OFF AT MASONDO C BECOMES R14 AND PROCEED TO JUNCTION OF VRYHEID AND MI VRYHEID.AT THE FIRST ROBOT, TURN RIGHT AND SHORT LEFT V	ELMOTH ROADS V	HICH BECOMES R43 AND PROCEED TO UTRECHT STREET IN		
12.10	2207GY1205GJ10047655 - NQUTU TO JOHANNESBURG CBD FROM NQUTU TAXI RANK INTO R34 TO BLOODRIVER, BYPASSING	UTRECHT, RIGHT	INTO N11 AND PROCEED AS IN ROUTE (JOHANNESBURG)		

×.	× 14				
3		transport		GAZETTE	
S.		Department: Transport		LGKZNG39-2020-JAN	
~	MUSINUE SUM	Province of KwaZulu-Natal		REGION: ALL	
1)	Application Nur	nber: APP0109376	2)	Gazette Number: LGKZNG39-2020-JAN	
3)	Applicant: SS G ID NO. 77072955 Association: NO		4)	Applicant Address: P.O BOX 436 NQUTHU 3135	
5)	Existing Licence ID NO. NOT APP	e <b>Holder:</b> NOT APPLICABLE <sup>°</sup> LICABLE	6)	Existing Licence Holder Address: NOT APPLICABLE	
7)	Type of applicat	tion: ADD AUTHORISATIONS/ROUTES	8)	Operating Licence Number: LGKZN0203000595	
9) 11)	Vehicle Type: M Region: UMZIN		10)	1 X 15 (SEATED) + 0 (STANDING)	
12.1	FROM NQUTHU LANDMAN, JOIN DAN PIENAAR S KROG STREET I VOSLOORUS TA	ING R68, RIGHT INTO AND LONG N11, BY PASS NE TREET (R543) INTO AND ALONG R23 TO STANDER NTO R23 BY PASSING GREYLINGSTAD AND BALFC	WCASTLE AND PR TON, PASSING THE DUR TOWARDS HE GERMISTON TAX	R33/R68 BYPASS DUNDEE ALONG VICTORIA STREET, INTO KAREL ROCEEDING THROUGH VOLKRUST ALONG JOUBERT STREET INTO ROUGH STANDERTON, ALONG BOTHA STREET, LOMBARD STREET EIDELBERG, TURN RIGHT INTO N3, PROCEED DIRECT INTO II RANK, OFF LOADING ONLY AND PROCEED DIRECT TO M2 INTO JTHU ALONG THE FORWARD ROUTE IN REVERSE.	
12.2		0047655 - NQUTU TO JOHANNESBURG CBD AXI RANK INTO R34 TO BLOODRIVER, BYPASSING	UTRECHT,RIGHT	INTO N11 AND PROCEED AS IN ROUTE (JOHANNESBURG)	
12.3	2207GY2206KU10047656 - NQUTU TO DURBAN FROM NQUTHU TAXI RANK INTO AND ALONG R68 TO BABANANGO, RIGHT INTO R34, PASSING THROUGH MELMOTH, RIGHT INTO R66 PASSING THROUGH ESHOWE, PROCEED ALONG R66, RIGHT INTO R102 TO NGINGINDLOVU AND PROCEED TO STANGER ALONG R102, PASSING THROUGH STANGER AND TO N2, RIGHT INTO R1020/N2 AND PROCEED DIRECT TO DURBAN INTO R102 INTO UMNGENI ROAD (R102) SETTING DOWN AT DURBAN STATION AND PROCEED ALONG UMNGENI ROAD INTO SOLDIERS WAY, RIGHT INTO LEOPOLD STREET, LEFT INTO MARKET STREET, RIGHT INTO SMITH STREET, RIGHT INTO WARWICK AVENUE, INTO UNIVERSITY AVENUE TAXI RANK AND RETURN ALONG WARWICK AVENUE, RIGHT INTO ALICE STREET, LEFT INTO ALBERT STREET, RIGHT INTO UMNGENI ROAD AND RETURN TO NQUTHU ALONG THE FORWARD ROUTE IN REVERSE.				
12.4	FROM NQUTHU	0047657 - NQUTU TO EMPANGENI TAXI RANK ALONG THE SAME ROUTE AS IN 3ABO' OMES MAIN ROAD AND PROCEED DIRECT TO EMI	VE,UP TO NKWALII PANGENI TAXI RAM	NI ALONG R66 AT KWALINI TURN LEFT INTO AND ALONG NK AND RETURN THE FORWARD ROUTE IN REVERSE.	
12.5	FROM NQUTHU	)047659 - NQUTU TO NONDWENI TAXI RANK TO NONDWENI TAXI RANK ALONG MAI G DOWN PASSENGERS EN ROUTE.	N ROAD (P36-2 AN	ID RETURN ALONG THE FORWARD ROUTE IN REVERSE.(PICKING	
12.6	FROM NONDWE R34 AND PROCE			NDLO - VRYHEID ROAD CROSSING WHICH IS R17, TURN LEFT INTO ND TURN LEFT INTO VRYHEID TAXI RANK AND RETURN ALONG	
12.7	2207GY2206YH1	0047661 - NQUTHU TO ULUNDI			
	T-JUNCTION FR			IANGO ALONG R68, TURN LEFT TO GRAVEL ROAD P432 DOWN TO / AND ALONG R66 INTO ULUNDI TAXI RANK AND RETURN WITH SOME	
12.8	2207GY2202DH1	0047662 - NQUTHU TO LADYSMITH			
	KAREL LANDMA	N STREET, JOINING R68 AND PROCEED ALONG R6	58, BYPASSING GL	EE, PASSING THROUGH DUNDEE ALONG VICTORIA STREET, INTO LENCOE, LEFT INTO ALONG N11-2 TO LADYSMITH. AT THE FIRST IK AND RETURN ALONG THE FORWARDS ROUTE IN REVERSE	
12.9	2207GY22068T1	0047663 - NQUTHU TO PIETERMARITZBURG			
	FROM NOUTHU TAXI RANK PROCEED AS PER ROUTE 31 TO LADYSMITH. UPON ENTERING LAD TO PIETERMARITZBURG VIA DUNDEE VIA WHICH BECOMES R33/R68 VIA GLENCOE R1YSMITH TURN LEFT AT THE FIRST TRAFFIC LIGHT INTO AND ALONG R44 INTO P325 BECOMING P544,INTO R103 BYPASSING COLENSO INTO N3 AND PROCEED DIRECT TO PIETERMARITZBURG. ENTERING PIETERMARITZBURG LEFT INTO THE CHURCH STREET OFF-RAMP, RIGHT INTO CHURCH STREET AND PROCEEDS INTO THE APPROVED TAXI RANK OFF CHURCH STREET AND RETURN ALONG THE FORWARD ROUTE IN REVERSE.				
12.10	FROM NQUTHU NEWCASTLE,IN	0047668 - NQUTU TO NEWCASTLE TAXI RANK INTO AND ALONG INTO AND ALONG PE TO ALLEN STREET AT THE LAST ROBOT TURN LEF TE IN REVERSE.	54 TO BLOOD RIVE T AND RIGHT TO N	ER,INTO R34(P41),INTO R37,LEFT INTO N11 AND PROCEED TO NEWCASTLE TAXI RANK RETURN TO NQUTHU ALONG THE	
12.11	FROM NQUTHU	)047669 - NQUTHU TO EMONDLO TO EMONDLO TAXI RANK ALONG P54,TURN OFF A TURN ALONG THE FORWARD ROUTE IN REVERSE		DSSING WHICH BECOMES R9 PICKING UP AND DROPPING OFF EN	
12.12	2207GY2207J51	0047671 - NQUTHU TO VRYHEID			
	FROM NOUTHU INTO AND ALONG P54, TURN OFF AT MASONDO CROSSING WHICH BECOMES R9, PROCEED ALONG MONDLO/GOBINSIMBI WHICH BECOMES R14 AND PROCEED TO JUNCTION OF VRYHEID AND MELMOTH ROADS WHICH BECOMES R43 AND PROCEED TO UTRECHT STREET IN VRYHEID.AT THE FIRST ROBOT, TURN RIGHT AND SHORT LEFT VRYHEID TAXI RANK AND RETURN ALONG THE FORWARD ROUTE IN REVERSE.				

		transport		GAZETTE		
9		Department: Transport		LGKZNG39-2020-JAN		
4	AUDITINE SAME	Province of KwaZulu-Natal		REGION: ALL		
1)	Application Num	nber: APP0109379	2)	Gazette Number: LGKZNG39-2020-JAN		
3)	Applicant: BR K ID NO. 49052754		4)	Applicant Address: PO BOX436		
		QUTHU DISTRICT PIONEERS TAXI ASSOC.		NQUTHU KWAZULU-NATAL 3135		
5)	Existing Licence ID NO. NOT APP	e Holder: NOT APPLICABLE PLICABLE	6)	Existing Licence Holder Address: NOT APPLICABLE		
7)	Type of applicat	tion: ADD AUTHORISATIONS/ROUTES	8)	Operating Licence Number: LGKZN0203000222		
9)	Vehicle Type: M		10)	1 X 15 (SEATED) + 0 (STANDING)		
11) 12.1	Region: UMZIN	(ATHI 0047654 - NQUTU TO JOHANNESBURG				
	FROM NQUTHU LANDMAN, JOIN DAN PIENAAR S KROG STREET I VOSLOORUS TA AND ALONG N12	TAXI RANK R66 PROCEED TO MNYANDU CROSSING T ING R68, RIGHT INTO AND LONG N11, BY PASS NEWC. TREET (R543) INTO AND ALONG R23 TO STANDERTON NTO R23 BY PASSING GREYLINGSTAD AND BALFOUR XI RANK AND PROCEED INTO AND ALONG N17 TO GE 2, PEASE ROAD INTO BARA CITY TAXI RANK AND RETL	ASTLE AND PF J,PASSING THI TOWARDS HE RMISTON TAX	R33/R68 BYPASS DUNDEE ALONG VICTORIA STREET, INTO KAREL ROCEEDING THROUGH VOLKRUST ALONG JOUBERT STREET INTO ROUGH STANDERTON, ALONG BOTHA STREET, LOMBARD STREET, IDELBERG, TURN RIGHT INTO N3, PROCEED DIRECT INTO I RANK, OFF LOADING ONLY AND PROCEED DIRECT TO M2 INTO ITHU ALONG THE FORWARD ROUTE IN REVERSE.		
12.2	2207GY1205GJ1 FROM NQUTU T	0047655 - NQUTU TO JOHANNESBURG CBD AXI RANK INTO R34 TO BLOODRIVER, BYPASSING UTF	RECHT,RIGHT	INTO N11 AND PROCEED AS IN ROUTE (JOHANNESBURG)		
12.3	2207GY2207BP1	0047658 - NQUTHU TO DUNDEE				
		TAXI RANK, INTO P36/2 INTO R68, LEFT INTO R33 INTO UTHU ALONG THE FORWARD ROUTE IN REVERSE.	VICTORIA ST	REET, RIGHT INTO SMITH STREET INTO DUNDEE TAXI RANK AND		
12.4	FROM KWAMBA	0047672 - ZICOLE TO NQUTU THA TRADING STORE INTO AND ALONG D1347,RIGHT TE IN REVERSE.	INTO P54 AND	PROCEED TO NQUTHU TAXI RANK AND RETURN ALONG THE		
12.5			88 AND PROCE	ED TO NQUTHU TAXI RANK AND RETURN ALONG THE FORWARD		
12.6	FROM SILUTSH	2207GY2207GY00047674 - SILUTSHANA TO NQUTU FROM SILUTSHANA SUB RANK INTO AND ALONG R68 TO NQUTHU TAXI RANK AND RETURN ALONG THE FORWARD ROUTE IN RESERVE				
12.7		0050375 - MABULULWANE TO NQUTU WANE SUB TAXI RANK INTO AND ALONG D1297 INTO	R68 AND PRO	CEED TO NQUTHU TAXI RANK AND RETURN.		
12.8		0047675 - HLATHI DAM TO NQUTU AM SUB RANK INTO AND ALONG R68 TO NQUTHU TAX	I RANK AND R	ETURN ALONG THE FORWARD ROUTE IN RESERVE.		
12.9	FROM ISANDLW	0047676 - ISANDLWANA TO NQUTHU ANA SUB RANK INTO AND ALONG P58,TURN LEFT INT TE IN REVERSE.	O R68 AND PR	OCEED TO NQUTHU TAXI RANK AND RETURN ALONG THE		
12.10	FROM NQUTHU	0047659 - NQUTU TO NONDWENI TAXI RANK TO NONDWENI TAXI RANK ALONG MAIN R( G DOWN PASSENGERS EN ROUTE.	OAD (P36-2 AN	ID RETURN ALONG THE FORWARD ROUTE IN REVERSE.(PICKING		
12.11	FROM NONDWE R34 AND PROCE			IDLO - VRYHEID ROAD CROSSING WHICH IS R17, TURN LEFT INTO ND TURN LEFT INTO VRYHEID TAXI RANK AND RETURN ALONG		
12.12	2207GY2206YH1	0047661 - NQUTHU TO ULUNDI				
	T-JUNCTION FR			ANGO ALONG R68, TURN LEFT TO GRAVEL ROAD P432 DOWN TO A IND ALONG R66 INTO ULUNDI TAXI RANK AND RETURN WITH SOME		
12.13	2207GY2202DH1	0047662 - NQUTHU TO LADYSMITH				
	KAREL LANDMA	N STREET, JOINING R68 AND PROCEED ALONG R68, E	BYPASSING GL	EE, PASSING THROUGH DUNDEE ALONG VICTORIA STREET, INTO ENCOE, LEFT INTO ALONG N11-2 TO LADYSMITH. AT THE FIRST K AND RETURN ALONG THE FORWARDS ROUTE IN REVERSE		
12.14		0047663 - NQUTHU TO PIETERMARITZBURG				
	BECOMES R33/F BYPASSING COI OFF-RAMP, RIG	FROM NQUTHU TAXI RANK PROCEED AS PER ROUTE 31 TO LADYSMITH. UPON ENTERING LAD TO PIETERMARITZBURG VIA DUNDEE VIA WHICH BECOMES R33/R68 VIA GLENCOE R1YSMITH TURN LEFT AT THE FIRST TRAFFIC LIGHT INTO AND ALONG R44 INTO P325 BECOMING P544,INTO R103 BYPASSING COLENSO INTO N3 AND PROCEED DIRECT TO PIETERMARITZBURG. ENTERING PIETERMARITZBURG LEFT INTO THE CHURCH STREET OFF-RAMP, RIGHT INTO CHURCH STREET AND PROCEEDS INTO THE APPROVED TAXI RANK OFF CHURCH STREET AND RETURN ALONG THE FORWARD ROUTE IN REVERSE.				
12.15	FROM NQUTHU	10047664 - NQUTU TO QHUDENI TAXI RANK INTO AND ALONG R68 AND AND TURN RIC WARD ROUTE IN REVERSE.	GHT INTO P16/3	3 TO P32 KWABALOYI QHUDENI AND RETURN TO NQUTHU WITH		
12.16		10047665 - SIBONGILE TO NQUTU .E ALONG L1993 INTO R68 AND PROCEED INTO NQUTI	HU TAXI RANK	AND RETURN.		
12.17		0047666 - MABULULWANE TO NQUTU WANE SUB TAXI RANK INTO AND ALONG D1297 INTO	R68 AND PRO	CEED TO NQUTHU TAXI RANK AND RETURN.		
12.18			68 AND PROC	EED TO NQUTHU TAXI RANK AND RETURN ALONG THE FORWARD		
12.19	2207GY2207GY00050409 - HLAZAKAZI TO NQUTHO FROM HLAZAKAZI SUB TAXI RANK INTO AND ALONG D1362, INTO R68 AND PROCEED TO NQUTHU TAXI RANK AND RETURN.					



Transport

# GAZETTE LGKZNG39-2020-JAN

REGION: ALL

	Province of KwaZulu-Natal REGION: ALL
12.20	2207GY2207GY00050410 - MBOKODWENI TO NQUTU FROM MBOKODWE TO NQUTHU INTO AND ALONG L1992, INTO R68 PROCEED TO NQUTHU TAXI RANK AND RETURN.
12.21	2207GY2207GY00050411 - GRACE SUB TO NQUTU FROM GRACE SUB RANK INTO AND ALONG P53 TO NQUTHU TAXI RANK AND RETURN.
12.22	2207GY2207GY00050412 - GRACE SUB TO NZIMANDE FROM GRACE SUB RANK, INTO AND ALONG P54, INTO R34, RIGHT INTO P251 AND PROCEED TO NZIMANDE MINE AND RETURN.
12.23	2207GY2207GY00050414 - GRACE SUB TO mondio FROM GRACE SUB RANK TO MONDLO ALONG P411 AND RETURN.
12.24	2207GY2207GY00050415 - GRACE SUB TO DUNDEE FROM GRACE SUB RANK TO DUNDEE, INTO AND ALONG P54, LEFT INTO AND ALONG P34-2, INTO P33 INTO VICTORIA STREET, RIGHT INTO SMITH STREET, INTO THE DUNDEE TAXI RANK AND RETURN.
12.25	2207GY2207GY00050416 - GRACE SUB TO VRYHEID FROM GRACE SUB RANK TO VRYHEID, INTO AND ALONG P54, RIGHT INTO AND ALONG P34-2, INTO KERK –CHURCH STREET, TO THE VRYHEID TAXI RANK AND RETURN,
12.26	2207GY2207GY00050418 - GRACE SUB TO UTRECHT FROM GRACE SUB TAXI RANK, INTO AND ALONG P54, INTO R34 (P41), AND PROCEED TO UTRECHT, LEFT INTO UTRECHT TAXI RANK AND RETURN.

		<b>transport</b> Department: Transport		GAZETTE LGKZNG39-2020-JAN	
	STATE STATE	Province of KwaZulu-Natal		REGION: ALL	
1)	Application Nun	nber: APP0109499	2)	Gazette Number: LGKZNG39-2020-JAN	
3)	Applicant: EM N ID NO. 55081752 Association: NG		4)	Applicant Address: P O BOX 845 NQUTHU KWAZULU-NATAL	
5)	Existing Licence ID NO. NOT APP	Holder: NOT APPLICABLE	6)	3105 Existing Licence Holder Address: NOT APPLICABLE	
7)	Type of applicat	ion: ADD AUTHORISATIONS/ROUTES	8)	Operating Licence Number: LGKZN0203000058	
9)	Vehicle Type: M	INIBUS	10)	1 X 15 (SEATED) + 0 (STANDING)	
11)	Region: UMZINY	ΆΤΗΙ			
12.1	FROM NQUTHU LANDMAN, JOIN DAN PIENAAR S KROG STREET I VOSLOORUS TA AND ALONG N12	ING R68, RIGHT INTO AND LONG N11, BY PASS NEWC/ TREET (R543) INTO AND ALONG R23 TO STANDERTON NTO R23 BY PASSING GREYLINGSTAD AND BALFOUR XI RANK AND PROCEED INTO AND ALONG N17 TO GE , PEASE ROAD INTO BARA CITY TAXI RANK AND RETU	ASTLE AND PF I,PASSING THI TOWARDS HE RMISTON TAX	R33/R68 BYPASS DUNDEE ALONG VICTORIA STREET, INTO KAREL ROCEEDING THROUGH VOLKRUST ALONG JOUBERT STREET INTO ROUGH STANDERTON, ALONG BOTHA STREET, LOMBARD STREET, IDELBERG, TURN RIGHT INTO N3, PROCEED DIRECT INTO I RANK, OFF LOADING ONLY AND PROCEED DIRECT TO M2 INTO THU ALONG THE FORWARD ROUTE IN REVERSE.	
12.2		0047655 - NQUTU TO JOHANNESBURG CBD AXI RANK INTO R34 TO BLOODRIVER, BYPASSING UTF	RECHT,RIGHT	INTO N11 AND PROCEED AS IN ROUTE (JOHANNESBURG)	
12.3	2207GY2207BP10047658 - NQUTHU TO DUNDEE FROM NQUTHU TAXI RANK, INTO P36/2 INTO R68, LEFT INTO R33 INTO VICTORIA STREET, RIGHT INTO SMITH STREET INTO DUNDEE TAXI RANK AND				
12.4	RETURN TO NQUTHU ALONG THE FORWARD ROUTE IN REVERSE. 2207GY2207GY00047664 - NQUTU TO QHUDENI FROM NQUTHU TAXI RANK INTO AND ALONG R68 AND AND TURN RIGHT INTO P16/3 TO P32 KWABALOYI QHUDENI AND RETURN TO NQUTHU WITH				
12.5	2207GY2207GY0	VARD ROUTE IN REVERSE. 0047665 - SIBONGILE TO NQUTU E ALONG L1993 INTO R68 AND PROCEED INTO NQUTH	HU TAXI RANK	AND RETURN.	
12.6	2207GY2207GY00047666 - MABULULWANE TO NQUTU FROM MABULULWANE SUB TAXI RANK INTO AND ALONG D1297 INTO R68 AND PROCEED TO NQUTHU TAXI RANK AND RETURN.				
12.7	2207GY2207GY000476 72 - ZICOLE TO NQUTU FROM KWAMBATHA TRADING STORE INTO AND ALONG D1347,RIGHT INTO P54 AND PROCEED TO NQUTHU TAXI RANK AND RETURN ALONG THE FORWARD ROUTE IN REVERSE.				
12.8			8 AND PROCE	ED TO NQUTHU TAXI RANK AND RETURN ALONG THE FORWARD	
12.9		0047674 - SILUTSHANA TO NQUTU NA SUB RANK INTO AND ALONG R68 TO NQUTHU TA)	KI RANK AND F	RETURN ALONG THE FORWARD ROUTE IN RESERVE	
12.10		0050375 - MABULULWANE TO NQUTU WANE SUB TAXI RANK INTO AND ALONG D1297 INTO	R68 AND PRO	CEED TO NQUTHU TAXI RANK AND RETURN.	
12.11	2207GY2207GY0	0047675 - HLATHI DAM TO NQUTU AM SUB RANK INTO AND ALONG R68 TO NQUTHU TAX			
12.12	2207GY2207GY0	0047676 - ISANDLWANA TO NQUTHU ANA SUB RANK INTO AND ALONG P58,TURN LEFT INTO		OCEED TO NQUTHU TAXI RANK AND RETURN ALONG THE	
12.13	FROM NQUTHU	1047659 - NQUTU TO NONDWENI TAXI RANK TO NONDWENI TAXI RANK ALONG MAIN R 3 DOWN PASSENGERS EN ROUTE.	DAD (P36-2 AN	D RETURN ALONG THE FORWARD ROUTE IN REVERSE.(PICKING	
12.14	FROM NONDWE	ED INTO AND ALONG EAST STREET, LEFT INTO CHUR		IDLO - VRYHEID ROAD CROSSING WHICH IS R17, TURN LEFT INTO ND TURN LEFT INTO VRYHEID TAXI RANK AND RETURN ALONG	
12.15	_	0047661 - NQUTHU TO ULUNDI			
	T-JUNCTION FRO			ANGO ALONG R68, TURN LEFT TO GRAVEL ROAD P432 DOWN TO A ND ALONG R66 INTO ULUNDI TAXI RANK AND RETURN WITH SOME	
12.16	_	0047662 - NQUTHU TO LADYSMITH			
	KAREL LANDMA	N STREET, JOINING R68 AND PROCEED ALONG R68, B	YPASSING GL	EE, PASSING THROUGH DUNDEE ALONG VICTORIA STREET, INTO ENCOE, LEFT INTO ALONG N11-2 TO LADYSMITH. AT THE FIRST K AND RETURN ALONG THE FORWARDS ROUTE IN REVERSE	
12.17	2207GY22068T10	0047663 - NQUTHU TO PIETERMARITZBURG			
	BECOMES R33/F BYPASSING COL	R68 VIA GLENCOE R1YSMITH TURN LEFT AT THE FIRS ENSO INTO N3 AND PROCEED DIRECT TO PIETERMA IT INTO CHURCH STREET AND PROCEEDS INTO THE .	T TRAFFIC LIG RITZBURG. EN	ERING LAD TO PIETERMARITZBURG VIA DUNDEE VIA WHICH HT INTO AND ALONG R44 INTO P325 BECOMING P544,INTO R103 ITERING PIETERMARITZBURG LEFT INTO THE CHURCH STREET XI RANK OFF CHURCH STREET AND RETURN ALONG THE	
12.18			68 AND PROC	EED TO NQUTHU TAXI RANK AND RETURN ALONG THE FORWARD	



transport

## Transport Province of KwaZulu-Natal

# GAZETTE LGKZNG39-2020-JAN

**REGION: ALL** 

12.19	2207GY2207GY00050409 - HLAZAKAZI TO NQUTHO FROM HLAZAKAZI SUB TAXI RANK INTO AND ALONG D1362, INTO R68 AND PROCEED TO NQUTHU TAXI RANK AND RETURN.
12.20	2207GY2207GY00050411 - GRACE SUB TO NQUTU FROM GRACE SUB RANK INTO AND ALONG P53 TO NQUTHU TAXI RANK AND RETURN.
12.21	2207GY2207GY00050410 - MBOKODWENI TO NQUTU FROM MBOKODWE TO NQUTHU INTO AND ALONG L1992, INTO R68 PROCEED TO NQUTHU TAXI RANK AND RETURN.
12.22	2207GY2207GY00050412 - GRACE SUB TO NZIMANDE FROM GRACE SUB RANK, INTO AND ALONG P54, INTO R34, RIGHT INTO P251 AND PROCEED TO NZIMANDE MINE AND RETURN.
12.23	2207GY2207GY00050414 - GRACE SUB TO mondlo FROM GRACE SUB RANK TO MONDLO ALONG P411 AND RETURN.
12.24	2207GY2207GY00050415 - GRACE SUB TO DUNDEE FROM GRACE SUB RANK TO DUNDEE, INTO AND ALONG P54, LEFT INTO AND ALONG P34-2, INTO P33 INTO VICTORIA STREET, RIGHT INTO SMITH STREET, INTO THE DUNDEE TAXI RANK AND RETURN.
12.25	2207GY2207GY00050416 - GRACE SUB TO VRYHEID FROM GRACE SUB RANK TO VRYHEID, INTO AND ALONG P54, RIGHT INTO AND ALONG P34-2, INTO KERK –CHURCH STREET, TO THE VRYHEID TAXI RANK AND RETURN,
12.26	2207GY2207GY00050418 - GRACE SUB TO UTRECHT FROM GRACE SUB TAXI RANK, INTO AND ALONG P54, INTO R34 (P41), AND PROCEED TO UTRECHT, LEFT INTO UTRECHT TAXI RANK AND RETURN.

	<b>transport</b> Department:         Transport         Province of KwaZulu-Natal		GAZETTE LGKZNG39-2020-JAN REGION: ALL	
1)	Application Number: APP0109502	2)	Gazette Number: LGKZNG39-2020-JAN	
3)	Applicant: DH KUNENE ID NO. 6107055414087 Association: NQUTHU DISTRICT PIONEERS TAXI ASSOC.	4)	Applicant Address: P O BOX 2607 NQUTHU KWAZULU-NATAL 3135	
5)	Existing Licence Holder: NOT APPLICABLE ID NO. NOT APPLICABLE	6)	Existing Licence Holder Address: NOT APPLICABLE	
7)	Type of application: ADD AUTHORISATIONS/ROUTES	8)	Operating Licence Number: LGKZN0203000597	
9)	Vehicle Type: MINIBUS	10)	1 X 15 (SEATED) + 0 (STANDING)	
11)	Region: UMZINYATHI	2		
12.1	KROG STREET INTO R23 BY PASSING GREYLINGSTAD AND BALFO VOSLOORUS TAXI RANK AND PROCEED INTO AND ALONG N17 TO AND ALONG N12, PEASE ROAD INTO BARA CITY TAXI RANK AND R 2207GY1205GJ10047655 - NQUTU TO JOHANNESBURG CBD	WCASTLE AND PF FON,PASSING THI UR TOWARDS HE GERMISTON TAX ETURN INTO NQU	ROCEEDING THROUGH VOLKRUST ALONG JOUBERT STREET INTO ROUGH STANDERTON, ALONG BOTHA STREET, LOMBARD STREET, IDELBERG, TURN RIGHT INTO N3, PROCEED DIRECT INTO I RANK, OFF LOADING ONLY AND PROCEED DIRECT TO M2 INTO ITHU ALONG THE FORWARD ROUTE IN REVERSE.	
12.3	FROM NQUTU TAXI RANK INTO R34 TO BLOODRIVER, BYPASSING UTRECHT,RIGHT INTO N11 AND PROCEED AS IN ROUTE (JOHANNESBURG)         2207GY2206KU10047656 - NQUTU TO DURBAN         FROM NQUTHU TAXI RANK INTO AND ALONG R68 TO BABANANGO, RIGHT INTO R34,PASSING THROUGH MELMOTH, RIGHT INTO R66 PASSING         THROUGH ESHOWE, PROCEED ALONG R66,RIGHT INTO R102 TO NGINGINDLOVU AND PROCEED TO STANGER ALONG R102,PASSING THROUGH         STANGER AND TO N2,RIGHT INTO R1020/N2 AND PROCEED DIRECT TO DURBAN INTO R102 INTO UMNGENI ROAD (R102) SETTING DOWN AT DURBAN         STATION AND PROCEED ALONG UMNGENI ROAD INTO SOLDIERS WAY, RIGHT INTO LEOPOLD STREET, LEFT INTO MARKET STREET,RIGHT INTO         SMITH STREET,RIGHT INTO WARWICK AVENUE, INTO UNIVERSITY AVENUE TAXI RANK AND RETURN ALONG WARWICK AVENUE, RIGHT INTO ALICE         STREET, LEFT INTO ALBERT STREET,RIGHT INTO UNIVERSITY AVENUE TAXI RANK AND RETURN ALONG THE FORWARD ROUTE IN REVERSE.			
12.4	2207GY2207GY00047657 - NQUTU TO EMPANGENI FROM NQUTHU TAXI RANK ALONG THE SAME ROUTE AS IN 3ABOV R34,WHICH BECOMES MAIN ROAD AND PROCEED DIRECT TO EMP			
12.5	2207GY2207BP10047658 - NQUTHU TO DUNDEE			
	FROM NQUTHU TAXI RANK, INTO P36/2 INTO R68, LEFT INTO R33 IN RETURN TO NQUTHU ALONG THE FORWARD ROUTE IN REVERSE.	NTO VICTORIA ST	REET, RIGHT INTO SMITH STREET INTO DUNDEE TAXI RANK AND	
12.6	2207GY2202BQ10047668 - NQUTU TO NEWCASTLE FROM NQUTHU TAXI RANK INTO AND ALONG INTO AND ALONG P5- NEWCASTLE, INTO ALLEN STREET AT THE LAST ROBOT TURN LEF FORWARD ROUTE IN REVERSE.			
12.7	2207GY2207J510047669 - NQUTHU TO EMONDLO FROM NQUTHU TO EMONDLO TAXI RANK ALONG P54,TURN OFF A ROUTE AND RETURN ALONG THE FORWARD ROUTE IN REVERSE.	T MASONDO CRO	SSING WHICH BECOMES R9 PICKING UP AND DROPPING OFF EN	
12.8	2207GY2207J510047671 - NQUTHU TO VRYHEID FROM NQUTHU INTO AND ALONG P54,TURN OFF AT MASONDO CR BECOMES R14 AND PROCEED TO JUNCTION OF VRYHEID AND ME VRYHEID.AT THE FIRST ROBOT, TURN RIGHT AND SHORT LEFT VF	LMOTH ROADS W	HICH BECOMES R43 AND PROCEED TO UTRECHT STREET IN	

		<b>transport</b> Department: Transport Province of KwaZulu-Natal		GAZETTE LGKZNG39-2020-JAN REGION: ALL		
	and the stand					
1) 3)	Applicant: JM B ID NO. 61021154		2) 4)	Gazette Number: LGKZNG39-2020-JAN Applicant Address: P.O. BOX170 NQUTHU KWAZULU-NATAL		
5)	Existing Licence ID NO. NOT APF	Holder: NOT APPLICABLE	6)	3135 Existing Licence Holder Address: NOT APPLICABLE		
7) 9) 11)	Type of applicat Vehicle Type: M Region: UMZIN		8) 10)	<b>Operating Licence Number</b> : LGKZN0203000262 1 X 15 (SEATED) + 0 (STANDING)		
12.1	FROM NQUTHU		VICTORIA ST	REET, RIGHT INTO SMITH STREET INTO DUNDEE TAXI RANK AND		
12.2	RETURN TO NQUTHU ALONG THE FORWARD ROUTE IN REVERSE. 2207J52207J500047660 - NONDWENI TO VRYHEID FROM NONDWENI INTO ALONG P63-2,LEFT INTO R48(P59-4) AND PROCEED TO MONDLO - VRYHEID ROAD CROSSING WHICH IS R17, TURN LEFT INTO R34 AND PROCEED INTO AND ALONG EAST STREET,LEFT INTO CHURCH STREET AND TURN LEFT INTO VRYHEID TAXI RANK AND RETURN ALONG FORWARD ROUTE IN RESERVE.					
12.3	2207GY2206YH10047661 - NQUTHU TO ULUNDI FROM NQUTHU TAXI RANK TO ULUNDI TAXI RANK PROCEED ALONG R68 TO BABANANGO ALONG R68, TURN LEFT TO GRAVEL ROAD P432 DOWN TO T-JUNCTION FROM VRYHEID TO MELMOTH (R34) RIGHT INTO AND R34, LEFT INTO AND ALONG R66 INTO ULUNDI TAXI RANK AND RETURN WITH SOM PASSENGERS ALONG THE FORWARD ROUTE IN RESERVE.					
12.4	2207GY2202DH10047662 - NQUTHU TO LADYSMITH FROM NQUTHU TAXI RANK, INTO AND ALONG P36/1 (R68), LEFT INTO R33 TO DUNDEE, PASSING THROUGH DUNDEE ALONG VICTORIA STREET, INTO KAREL LANDMAN STREET, JOINING R68 AND PROCEED ALONG R68, BYPASSING GLENCOE, LEFT INTO ALONG N11-2 TO LADYSMITH. AT THE FIRST ROBOT, TURN LEFT INTO ILLING ROAD, AND PROCEEDS TO ILLING ROAD TAXI RANK AND RETURN ALONG THE FORWARDS ROUTE IN REVERSE					
12.5	2207GY22068T10047663 - NQUTHU TO PIETERMARITZBURG FROM NQUTHU TAXI RANK PROCEED AS PER ROUTE 31 TO LADYSMITH. UPON ENTERING LAD TO PIETERMARITZBURG VIA DUNDEE VIA WHICH BECOMES R33/R68 VIA GLENCOE R1YSMITH TURN LEFT AT THE FIRST TRAFFIC LIGHT INTO AND ALONG R44 INTO P325 BECOMING P544,INTO R103 BYPASSING COLENSO INTO N3 AND PROCEED DIRECT TO PIETERMARITZBURG. ENTERING PIETERMARITZBURG LEFT INTO THE CHURCH STREET OFF-RAMP, RIGHT INTO CHURCH STREET AND PROCEEDS INTO THE APPROVED TAXI RANK OFF CHURCH STREET AND RETURN ALONG THE FORWARD ROUTE IN REVERSE.					
12.6	FROM NQUTHU	0047664 - NQUTU TO QHUDENI TAXI RANK INTO AND ALONG R68 AND AND TURN RIG VARD ROUTE IN REVERSE.	GHT INTO P16/3	3 TO P32 KWABALOYI QHUDENI AND RETURN TO NQUTHU WITH		
12.7		0047665 - SIBONGILE TO NQUTU E ALONG L1993 INTO R68 AND PROCEED INTO NQUTI	HU TAXI RANK	AND RETURN.		
12.8		0047666 - MABULULWANE TO NQUTU WANE SUB TAXI RANK INTO AND ALONG D1297 INTO I	R68 AND PRO	CEED TO NQUTHU TAXI RANK AND RETURN.		
12.9			INTO P54 AND	PROCEED TO NQUTHU TAXI RANK AND RETURN ALONG THE		
12.10			8 AND PROCE	ED TO NQUTHU TAXI RANK AND RETURN ALONG THE FORWARD		
12.11		2207GY2207GY00047674 - SILUTSHANA TO NQUTU FROM SILUTSHANA SUB RANK INTO AND ALONG R68 TO NQUTHU TAXI RANK AND RETURN ALONG THE FORWARD ROUTE IN RESERVE				
12.12		0047675 - HLATHI DAM TO NQUTU AM SUB RANK INTO AND ALONG R68 TO NQUTHU TAX	I RANK AND R	ETURN ALONG THE FORWARD ROUTE IN RESERVE.		
12.13		0047676 - ISANDLWANA TO NQUTHU ANA SUB RANK INTO AND ALONG P58,TURN LEFT INT( TE IN REVERSE.	O R68 AND PR	OCEED TO NQUTHU TAXI RANK AND RETURN ALONG THE		
12.14			68 AND PROC	EED TO NQUTHU TAXI RANK AND RETURN ALONG THE FORWARD		
12.15		0050409 - HLAZAKAZI TO NQUTHO ZI SUB TAXI RANK INTO AND ALONG D1362, INTO R68 .	AND PROCEE	D TO NQUTHU TAXI RANK AND RETURN.		
12.16	2207GY2207GY00050410 - MBOKODWENI TO NQUTU FROM MBOKODWE TO NQUTHU INTO AND ALONG L1992, INTO R68 PROCEED TO NQUTHU TAXI RANK AND RETURN.					

		<b>transport</b> Department: Transport Province of KwaZulu-Natal		<b>GAZETTE</b> LGKZNG39-2020-JAN REGION: ALL	
1)	Application Num	nber: APP0113468	2)	Gazette Number: LGKZNG39-2020-JAN	
3)	Applicant: SM T ID NO. 67010756 Association: NG		4)	Applicant Address: P O BOX 436 NQUTHU KWAZULU-NATAL 3135	
5)	Existing Licence ID NO. NOT APP	e Holder: NOT APPLICABLE PLICABLE	6)	Existing Licence Holder Address: NOT APPLICABLE	
7)	Type of applicat	tion: ADD AUTHORISATIONS/ROUTES	8)	Operating Licence Number: LGKZN0203000761	
9)	Vehicle Type: M	IINIBUS	10)	1 X 15 (SEATED) + 0 (STANDING)	
11)	Region: UMZINY	YATHI			
12.1	2207GY1205GJ10047654 - NQUTU TO JOHANNESBURG FROM NQUTHU TAXI RANK R66 PROCEED TO MNYANDU CROSSING TURN LEFT TO R33/R68 BYPASS DUNDEE ALONG VICTORIA STREET, INTO KAREL LANDMAN, JOINING R68, RIGHT INTO AND LONG N11, BY PASS NEWCASTLE AND PROCEEDING THROUGH VOLKRUST ALONG JOUBERT STREET INTO DAN PIENAAR STREET (R543) INTO AND ALONG R23 TO STANDERTON,PASSING THROUGH STANDERTON, ALONG BOTHA STREET, LOMBARD STREET KROG STREET INTO R23 BY PASSING GREYLINGSTAD AND BALFOUR TOWARDS HEIDELBERG, TURN RIGHT INTO N3, PROCEED DIRECT INTO VOSLOORUS TAXI RANK AND PROCEED INTO AND ALONG N17 TO GERMISTON TAXI RANK, OFF LOADING ONLY AND PROCEED DIRECT TO M2 INTO AND ALONG N12, PEASE ROAD INTO BARA CITY TAXI RANK AND RETURN INTO NQUTHU ALONG THE FORWARD ROUTE IN REVERSE.				
12.2	FROM NQUTU T		ECHT,RIGHT	INTO N11 AND PROCEED AS IN ROUTE (JOHANNESBURG)	
12.3	2207GY2206KU10047656 - NQUTU TO DURBAN FROM NQUTHU TAXI RANK INTO AND ALONG R68 TO BABANANGO, RIGHT INTO R34,PASSING THROUGH MELMOTH, RIGHT INTO R66 PASSING THROUGH ESHOWE, PROCEED ALONG R66,RIGHT INTO R102 TO NGINGINDLOVU AND PROCEED TO STANGER ALONG R102,PASSING THROUGH STANGER AND TO N2,RIGHT INTO R1020/N2 AND PROCEED DIRECT TO DURBAN INTO R102 INTO UMNGENI ROAD (R102) SETTING DOWN AT DURBAN STATION AND PROCEED ALONG UMNGENI ROAD INTO SOLDIERS WAY, RIGHT INTO LEOPOLD STREET, LEFT INTO MARKET STREET,RIGHT INTO SMITH STREET,RIGHT INTO WARWICK AVENUE, INTO UNIVERSITY AVENUE TAXI RANK AND RETURN ALONG WARWICK AVENUE, RIGHT INTO ALICE STREET. LEFT INTO ALBERT STREET.RIGHT INTO UMNGENI ROAD AND RETURN TO NOUTHU ALONG THE FORWARD ROUTE IN REVERSE.				
12.4	FROM NQUTHU	)0047657 - NQUTU TO EMPANGENI TAXI RANK ALONG THE SAME ROUTE AS IN 3ABOVE,UF COMES MAIN ROAD AND PROCEED DIRECT TO EMPANG		INI ALONG R66 AT KWALINI TURN LEFT INTO AND ALONG NK AND RETURN THE FORWARD ROUTE IN REVERSE.	
12.5	2207GY2207BP1	0047658 - NQUTHU TO DUNDEE			
	FROM NQUTHU RETURN TO NQ	TAXI RANK, INTO P36/2 INTO R68, LEFT INTO R33 INTO V UTHU ALONG THE FORWARD ROUTE IN REVERSE.	VICTORIA ST	REET, RIGHT INTO SMITH STREET INTO DUNDEE TAXI RANK AND	
12.6	FROM NQUTHU NEWCASTLE,IN			ER,INTO R34(P41),INTO R37,LEFT INTO N11 AND PROCEED TO NEWCASTLE TAXI RANK RETURN TO NQUTHU ALONG THE	
12.7	FROM NQUTHU	0047669 - NQUTHU TO EMONDLO TO EMONDLO TAXI RANK ALONG P54,TURN OFF AT MA: TURN ALONG THE FORWARD ROUTE IN REVERSE.	SONDO CRO	DSSING WHICH BECOMES R9 PICKING UP AND DROPPING OFF EN	
12.8		0047671 - NQUTHU TO VRYHEID			
	BECOMES R14 A	AND PROCEED TO JUNCTION OF VRYHEID AND MELMO	TH ROADS V	BECOMES R9,PROCEED ALONG MONDLO/GOBINSIMBI WHICH VHICH BECOMES R43 AND PROCEED TO UTRECHT STREET IN IK AND RETURN ALONG THE FORWARD ROUTE IN REVERSE.	
12.9	FROM NQUTHU	0047659 - NQUTU TO NONDWENI TAXI RANK TO NONDWENI TAXI RANK ALONG MAIN RO/ G DOWN PASSENGERS EN ROUTE.	AD (P36-2 A)	ND RETURN ALONG THE FORWARD ROUTE IN REVERSE.(PICKING	
12.10	FROM NONDWE R34 AND PROCE	047660 - NONDWENI TO VRYHEID NI INTO ALONG P63-2,LEFT INTO R48(P59-4) AND PROC EED INTO AND ALONG EAST STREET,LEFT INTO CHURC TE IN RESERVE.	EED TO MOI H STREET A	NDLO - VRYHEID ROAD CROSSING WHICH IS R17, TURN LEFT INTO IND TURN LEFT INTO VRYHEID TAXI RANK AND RETURN ALONG	

		<b>transport</b> Department: Transport <b>Province of KwaZulu-Natal</b>		GAZETTE LGKZNG39-2020-JAN REGION: ALL	
1)	Application Nur	<b>nber:</b> APP0113860	2)	Gazette Number: LGKZNG39-2020-JAN	
3)	Applicant: JC M ID NO. 88022857 Association: NC		4)	Applicant Address: P.O.BOX 3054 NQUTHU KWAZULU- NATAL	
5)	Existing Licenc ID NO. NOT APF	e Holder: NOT APPLICABLE PLICABLE	6)	3135 Existing Licence Holder Address: NOT APPLICABLE	
7)	Type of applicat	tion: ADD AUTHORISATIONS/ROUTES	8)	Operating Licence Number: LGKZN0203000591	
9)	Vehicle Type: M	IINIBUS	10)	1 X 15 (SEATED) + 0 (STANDING)	
11)	Region: UMZIN	YATHI			
12.1	2207GY1205GJ10047654 - NQUTU TO JOHANNESBURG FROM NQUTHU TAXI RANK R66 PROCEED TO MNYANDU CROSSING TURN LEFT TO R33/R68 BYPASS DUNDEE ALONG VICTORIA STREET, INTO KAREL LANDMAN, JOINING R68, RIGHT INTO AND LONG N11, BY PASS NEWCASTLE AND PROCEEDING THROUGH VOLKRUST ALONG JOUBERT STREET INTO DAN PIENAAR STREET (R543) INTO AND ALONG R23 TO STANDERTON,PASSING THROUGH STANDERTON, ALONG BOTHA STREET, LOMBARD STREET, KROG STREET INTO R23 BY PASSING GREYLINGSTAD AND BALFOUR TOWARDS HEIDELBERG, TURN RIGHT INTO N3, PROCEED DIRECT INTO VOSLOORUS TAXI RANK AND PROCEED INTO AND ALONG N17 TO GERMISTON TAXI RANK, OFF LOADING ONLY AND PROCEED DIRECT TO M2 INTO AND ALONG N12, PEASE ROAD INTO BARA CITY TAXI RANK AND RETURN INTO NQUTHU ALONG THE FORWARD ROUTE IN REVERSE.				
12.2	FROM NQUTU T		ECHT,RIGHT	INTO N11 AND PROCEED AS IN ROUTE (JOHANNESBURG)	
12.3	2207GY2206KU10047656 - NQUTU TO DURBAN FROM NQUTHU TAXI RANK INTO AND ALONG R68 TO BABANANGO, RIGHT INTO R34, PASSING THROUGH MELMOTH, RIGHT INTO R66 PASSING THROUGH ESHOWE, PROCEED ALONG R66, RIGHT INTO R102 TO NGINGINDLOVU AND PROCEED TO STANGER ALONG R102, PASSING THROUGH STANGER AND TO N2, RIGHT INTO R1020/N2 AND PROCEED DIRECT TO DURBAN INTO R102 INTO UMNGENI ROAD (R102) SETTING DOWN AT DURBAN STATION AND PROCEED ALONG UMNGENI ROAD INTO SOLDIERS WAY, RIGHT INTO LEOPOLD STREET, LEFT INTO MARKET STREET, RIGHT INTO ALICE STREET, RIGHT INTO WARWICK AVENUE, INTO UNIVERSITY AVENUE TAXI RANK AND RETURN ALONG WARWICK AVENUE, RIGHT INTO ALICE STREET, RIGHT INTO ALBERT STREET, RIGHT INTO UMNCENI ROAD AND RETURN TO NQUTHU ALONG THE FORWARD ROUTE IN REVERSE.				
12.4	FROM NQUTHU	10047658 - NQUTHU TO DUNDEE TAXI RANK, INTO P36/2 INTO R68, LEFT INTO R33 INTO ' UTHU ALONG THE FORWARD ROUTE IN REVERSE.	VICTORIA ST	REET, RIGHT INTO SMITH STREET INTO DUNDEE TAXI RANK AND	
12.5	FROM NQUTHU NEWCASTLE,IN			R,INTO R34(P41),INTO R37,LEFT INTO N11 AND PROCEED TO NEWCASTLE TAXI RANK RETURN TO NQUTHU ALONG THE	
12.6	FROM NQUTHU	0047669 - NQUTHU TO EMONDLO TO EMONDLO TAXI RANK ALONG P54,TURN OFF AT MA TURN ALONG THE FORWARD ROUTE IN REVERSE.	SONDO CRO	SSING WHICH BECOMES R9 PICKING UP AND DROPPING OFF EN	
12.7	2207GY2207J51	0047671 - NQUTHU TO VRYHEID			
	FROM NQUTHU INTO AND ALONG P54, TURN OFF AT MASONDO CROSSING WHICH BECOMES R9, PROCEED ALONG MONDLO/GOBINSIMBI WHICH BECOMES R14 AND PROCEED TO JUNCTION OF VRYHEID AND MELMOTH ROADS WHICH BECOMES R43 AND PROCEED TO UTRECHT STREET IN VRYHEID.AT THE FIRST ROBOT, TURN RIGHT AND SHORT LEFT VRYHEID TAXI RANK AND RETURN ALONG THE FORWARD ROUTE IN REVERSE.				
12.8	2207GY2207J510047659 - NQUTU TO NONDWENI FROM NQUTHU TAXI RANK TO NONDWENI TAXI RANK ALONG MAIN ROAD (P36-2 AND RETURN ALONG THE FORWARD ROUTE IN REVERSE.(PICKING UP AND SETTING DOWN PASSENGERS EN ROUTE.				
12.9	FROM NONDWE R34 AND PROCE			IDLO - VRYHEID ROAD CROSSING WHICH IS R17, TURN LEFT INTO ND TURN LEFT INTO VRYHEID TAXI RANK AND RETURN ALONG	

		<b>transport</b> Department: Transport Province of KwaZulu-Natal		GAZETTE LGKZNG39-2020-JAN REGION: ALL
1)	Application Nun	<b>1ber:</b> APP0114446	2)	Gazette Number: LGKZNG39-2020-JAN
3)	Applicant: NZ M ID NO. 68040554 Association: NC		4)	Applicant Address: P.O BOX 436 NQUTHU KWAZULU-NATAL 3135
5)	Existing Licence ID NO. NOT APP	• Holder: NOT APPLICABLE LICABLE	6)	Existing Licence Holder Address: NOT APPLICABLE
7)	Type of applicat	ion: ADD AUTHORISATIONS/ROUTES	8)	Operating Licence Number: LGKZN0203000166
9)	Vehicle Type: M	INIBUS	10)	1 X 15 (SEATED) + 0 (STANDING)
11)	Region: UMZINY	ΆΤΗΙ		
12.1	FROM NQUTHU THROUGH ESHO STANGER AND T STATION AND PI SMITH STREET,I	DWE, PROCEED ALONG R66,RIGHT INTO R102 TO NGI TO N2,RIGHT INTO R1020/N2 AND PROCEED DIRECT T ROCEED ALONG UMNGENI ROAD INTO SOLDIERS WA RIGHT INTO WARWICK AVENUE, INTO UNIVERSITY AV	NGINDLOVU AI O DURBAN INT N, RIGHT INTO ENUE TAXI RA	PASSING THROUGH MELMOTH, RIGHT INTO R66 PASSING ND PROCEED TO STANGER ALONG R102, PASSING THROUGH O R102 INTO UMNGENI ROAD (R102) SETTING DOWN AT DURBAN LEOPOLD STREET, LEFT INTO MARKET STREET, RIGHT INTO NK AND RETURN ALONG WARWICK AVENUE, RIGHT INTO ALICE NQUTHU ALONG THE FORWARD ROUTE IN REVERSE.
12.2	FROM NQUTHU			NI ALONG R66 AT KWALINI TURN LEFT INTO AND ALONG NK AND RETURN THE FORWARD ROUTE IN REVERSE.
12.3	2207GY2207BP1	0047658 - NQUTHU TO DUNDEE		
		TAXI RANK, INTO P36/2 INTO R68, LEFT INTO R33 INTO JTHU ALONG THE FORWARD ROUTE IN REVERSE.	O VICTORIA ST	REET, RIGHT INTO SMITH STREET INTO DUNDEE TAXI RANK AND
12.4	FROM NQUTHU	TO ALLEN STREET AT THE LAST ROBOT TURN LEFT A		R,INTO R34(P41),INTO R37,LEFT INTO N11 AND PROCEED TO NEWCASTLE TAXI RANK RETURN TO NQUTHU ALONG THE
12.5	FROM NQUTHU	047669 - NQUTHU TO EMONDLO TO EMONDLO TAXI RANK ALONG P54,TURN OFF AT M FURN ALONG THE FORWARD ROUTE IN REVERSE.	IASONDO CRO	SSING WHICH BECOMES R9 PICKING UP AND DROPPING OFF EN
12.6	FROM NQUTHU BECOMES R14 A VRYHEID.AT THI	ND PROCEED TO JUNCTION OF VRYHEID AND MELM	OTH ROADS W	BECOMES R9,PROCEED ALONG MONDLO/GOBINSIMBI WHICH HICH BECOMES R43 AND PROCEED TO UTRECHT STREET IN K AND RETURN ALONG THE FORWARD ROUTE IN REVERSE.
	FROM NQUTHU		OAD (P36-2 AN	D RETURN ALONG THE FORWARD ROUTE IN REVERSE.(PICKING

		<b>transport</b> Department: Transport <b>Province of KwaZulu-Natal</b>		GAZETTE LGKZNG39-2020-JAN REGION: ALL
1) 3)	Applicant: AP Z ID NO. 53040106		2) 4)	Gazette Number: LGKZNG39-2020-JAN Applicant Address: A515 KWADABEKA CLERMONT DURBAN KWA-ZULU NATAL 3620
5)	Existing Licence ID NO. NOT APP	e Holder: NOT APPLICABLE PLICABLE	6)	Existing Licence Holder Address: NOT APPLICABLE
7) 9) 11)	Vehicle Type: M Region: DURBA	N WEST	8) 10)	<b>Operating Licence Number:</b> 1257963 1 X 9-16 (SEATED) + 0 (STANDING)
12.1	FROM CLERMOD TURN RIGHT IN TRAFFORD ROA ROUTE TO CLEF FROM CLERMOD STREET, TURN	TO LAUGHT STREET, TURN LEFT INTO GLENUGIE ROAD, TI ID JOIN GOODWOOD ROAD, TURN LEFT INTO MAHOGANY RMONT TAXI RANK. NT TAXI RANK TURN RIGHT INTO CLERMONT ROAD JOIN P RIGHT INTO LAUTH STREET, TURN LEFT INTO GLENUGIE P	URN LEFT ROAD A T OSSELT F ROAD, TUI	OIN SHEPSTONE ROAD, TURN RIGHT INTO CROMPTON STREET, TINTO OLD MAIN ROAD, JOIN RICHMOND ROAD, TURN RIGHT INTO TO A DESIGNATED TAXI STOP AND RETURN ALONG THE SAME ROAD JOIN SHEPSTONE ROAD, TURN RIGHT INTO CROMPTON RN RIGHT INTO OLD MAIN ROAD JOIN RICHMOND ROAD, TURN TAXI STOP AND RETURN TO CLERMONT TAXI RANK ALONG THE
	TURN RIGHT IN ALEXANDER RC	FO LAUTH STREET, TURN LEFT INTO GLENUGIE ROAD TUR	RN RIGHT	ROAD SHEPSTONE ROAD, TURN RIGHT INTO CROMPTON STREET, INTO OLD MAIN ROAD JOIN RICHMOND ROAD, TURN RIGHT INTO NAD, TURN RIGHT INTO CLARK ROAD, TURN LEFT INTO ALEXANDER .ERMONT TAXI RANK.
12.2	GENERAL CONE 1).PASSENGER3 2) ON THE INBO AVENUE TAXI R 3) ON THE TRIP 4) ENTRY OR R4 MUST BE SUPPI 5) WITHOUT HAY ACT 2000, THE F 6) AT RANKS, W RANK, EXCESS 7)RANK PERMIT TOWNS AND CI 8) THE ALLOCA GOOD FAITH AN CONFLICT DUE ERROR.IN SUCF	UND TRIP TO DURBAN, NO PASSENGERS MAY BE PICKED ANK NO.231 TO MOLWENI WYEBANK, NO PASSENGERS MAY BE SET D INKING ON PRIVATE PROPERTY IS NOT PERMITTED WITHO LIED TO THE BOARD. VING ENTERED INTO AN AGREEMENT WITH OTHER OPERA PICKING UP OR SETTING OF PASSENGERS ON SUCH AGRE HETHER ON-STREET OR OFF-STREET, ONLY THE TAXIS TH VEHICLES MUST HOLD ELSEWHERE. S OR LETTERS OF AUTHORITY MUST BE PRODUCED IN RE FIES AND IN PARTICULAR INTER-PROVINCIAL DESTINATION FION OF ANY ROUTE OR PORTION OF ROUTE IS SUBJECT	UPEN RC OWN UNT OUT THE ' ATORS ON EEMENT N HAT CAN ESPECT C NS. TO THE C PIRE THA R FALSE I ED TO THE	WRITTEN PERMISSION OF THE LANDLORD, A COPY OF WHICH A COMMON ROUTE, AS CONTEMPLATED BY SECTION 88(2) OF JUST BE SUPPLIED TO THE BOARD. BE ACCOMADATED IN THE DEMARCATED AREA MAY OCCUPY THE OF ALL RANKS IN MUNICIPAL AREAS, IN PARTICULAR MAJOR ONDITION THAT IT HAS BEEN APPROVED AND ALLOCATED IN IT THE ROUTE OR PORTION THERE OF WILL, OR HAS CAUSED NFORMATION SUPPLIED TO THE BOARD OR AS RESULT OF AN E BOARD FOR CORRECTION.
12.3	FROM CLERMO ROAD, TURN RI ALIWAL STREET UNIVERSITY AV	GHT INTO M13 JOIN N3, WESTERN FREE WAY, TURN RIGHT , TURN LEFT INTO PINE STREET, TURN RIGHT INTO RUSSI	T INTO GF ELL STRE AND RET	ROAD, TURN LEFT INTO OTTO VOLEK ROAD JOIN STAPLETON REY STREET, TURN LEFT INTO WEST STREET, TURN LEFT INTO ET, TURN LEFT INTO LEOPOLD STREET, JOIN MARKET STREET, URN WITH WARWICK AVENUE, TURN LEFT INTO CANNONGATE
12.4	FROM CLERMO STREET, TURN TAXI RANK. RETURN FROM HILL STR STREET, TURN	RIGHT INTO UNION LANE, TURN LEFT INTO GLENUGIE ROA	AD JOIN M	ROAD JOIN SHEPSTONE ROAD, TURN RIGHT INTO CROMPTON IOODIE STREET, TURN RIGHT INTO HILL STREET INTO HILL STREET N RIGHT INTO LAUTH STREET, TURN LEFT INTO CROMPTON IT ROAD TURN RIGHT INTO NORTH ROAD TO CLERMONT TAXI
12.5	FROM UNIVERS RAMP TO SPINE	EROAD ALONG SPINE ROAD, RIGHT INTO SPINE ROAD EXT E ROAD, TURN TO N3, JOIN WESTERN FREE WAY, TURN R	. LEADIN	DNGATE ROAD, INTO WESTERN FREEWAY (N3) LEFT INTO OFF- G TO THE WESTVILLE PRISON. FROM WESTVILLE PRISON TURN MARKET STREET, UNIVERSITY AVENUE TURN RIGHT TO RANK
12.6	FROM RANK NO			3 TO JOIN UNDERWOOD ROAD TURN INTO CAVERSHAME TURN TAXI RANK AND RETURN ALONG THE SAME ROUTE IN REVERSE

		transport	GAZETTE	
2		Department:		
		Transport	REGION: ALL	
	SISTINUME SAUR	Province of KwaZulu-Natal	REGION. ALL	
12.7	FROM UNIVERS CANNONGATE F		TURN RIGHT TO WILLS ROAD, TURN LEFT TO WARWICK AVENUE, TURN LEFT TO DFF RAMP TO DOKODWENI ON R66, TURN LEFT TO MELMOTH ON R34, TURN LEFT TO ITU TAXI RANK AND RETURN TO	) R68
	R102, PASS MAN BALLITO TOWAR PROCEED TO LE	NDENI, STANGER, MAY DROP OFF PASSEN RDS DURBAN NORTH, GO THROUGH M4 TC EOPOLD STREET, TURN LEFT TO MARKET I	DPPING OFF PASSENGERS, PROCEED ON R66 TOWARDS DOKODWENI, TURN RIGHT IGERS, BACK TO R66, TURN RIGHT TO N2, PROCEED AND TURN LEFT P445, RIGHT M4 ) STANGER STREET INTO PRINCE ALFRED STREET, TURN RIGHT TO ORDINANCE ROA ROAD, RIGHT INTO A SERVICE ROAD, BEHIND ENGLISH MARKET, RIGHT AGAIN INTO A NTO UNIVERSITY PARK TAXI RANK IN DURBAN	, PASS AD,
12.8	2206PB21004R0	0048115 - CLERMONT TO DURBAN		
	M13 JOIN N3, WI INTO PINE STRE RANK NO. 231 W	ESTERN FREE WAY TURN RIGHT INTO GRE EET, TURN RIGHT INTO RUSSEL STREET, TI	NT ROAD TURN LEFT INTO OTTO VOLEK ROAD JOIN STAPLETON ROAD, TURN RIGHT EY STREET TURN LEFT INTO WEST STREET TURN LEFT INTO ALIWAL STREET TURN IURN LEFT INTO LEOPOLD, JOIN MARKET STREET, UNIVERSITY AVENUE TURN RIGHT RWICK AVENUE TURN LEFT INTO CANNONGATE ROAD INTO N3 OFF RAMP AND USE S	EFT
12.9	2206PB2206R40	0048117 - CLERMONT TO WESTMEAD		
	TURN RIGHT IN TRAFFORD ROA ROUTE TO CLEF CLERMONT ROA LEFT INTO GLEM MONZA ROAD T WESTMEAD/BAF TURN RIGHT IN JOIN RICHMONE	TO LAUGHT STREET TURN LEFT INTO GLEN AD JOIN GOODWOOD ROAD, TURN LEFT IN RMONT TAXI RANK. (II)CLERMONT TO WES AD JOIN POSSELT ROAD JOIN SHEPSTONE NUGIE ROAD TURN RIGHT INTO OLD MAIN I O A DESIGNATED TAXI STOP AND RETURN KERY AND RETURN FROM CLERMONT TAXI TO CROMPTON STREET TURN RIGHT INTO A ROAD TURN RIGHT INTO ALEXANDER RO	NT ROAD JOIN POSSELT ROAD SHEPSTONE ROAD, TURN RIGHT INTO CROMPTON ST NUGIE ROAD, TURN LEFT INTO OLD MAIN ROAD, JOIN RICHMOND ROAD, TURN RIGHT TO MAHOGANY ROAD A TO A DESIGNATED TAXI STOP AND RETURN ALONG THE SAW STMEAD/ METROFILE AND RETURN FROM CLERMONT TAXI RANK TURN RIGHT INTO ROAD TURN RIGHT INTO CROMPTON STREET TURN RIGHT INTO LAUGHT STREET TI ROAD JOIN RICHMOND ROAD TURN RIGHT INTO TRAFFORD ROAD JOIN HILLCLIMB RG I TO CLERMONT TAXI RANK ALONG THE SAME ROUTE. (III) CLERMONT TO I RANK TURN RIGHT INTO CLERMONT ROAD JOIN POSSELT ROAD JOIN SHEPSTONE I LAUGHT STREET TURN LEFT INTO GLENUGIE ROAD TURN RIGHT INTO OLD MAIN RO AD TURN LEFT TO MALCOLM ROAD TURN RIGHT INTO CICIIT ROAD TURN RIGHT INTO CLERMONT TAXI F	TINTO ME URN OAD TO ROAD DAD NTO
12.10	2206PB2206RK0	0048116 - CLERMONT TO PINETOWN		
	STREET, TURN I RANK AND RETU INTO CROMPTO	RIGHT INTO UNION LANE, TURN LEFT INTO JRN WITH HILL STREET TURN LEFT INTO M	NT ROAD JOIN POSSELT ROAD JOIN SHEPSTONE ROAD, TURN RIGHT INTO CROMPTC ) GLENUGIE ROAD JOIN MOODIE, TURN RIGHT INTO HILL STREET INTO HILL STREET I /OODIE STREET JOIN GLENUGIE ROAD TURN RIGHT INTO LAUGHT STREET, TURN LEI ROAD JOIN POLSSELT ROAD CLERMONT ROAD JOIN CLERMONT ROAD TURN RIGHT I	TAXI FT
12.11	2206PC21004R0	0048108 - KWADABEKA TO DURBAN		
	JOINING OTTO N TURN LEFT INTO INTO LEOPOLD AVENUE TURN I KWA-DABEKA "A	/OLEK ROAD, JOIN STAPLETON ROAD, JOI D WEST STREET, TURN LEFT INTO ALIWAL STREET, TO CITY MARKET, UNIVERSITY AN LEFT INTO CANNONGATE ROAD ALONG N3 " TAXI RANK.	JRN LEFT INTO NORTH ROAD, TURN RIGHT INTO 3RD AVENUE JOIN DINKELMAN ROAD N M13, JOIN N3 TURN RIGHT INTO WESTERN FREEWAY, TURN RIGHT INTO GREY STR STREET, TURN LEFT INTO PINE STREET, TURN RIGHT INTO RUSSEL STREET, TURN L VENUE TURN RIGHT INTO RANK NO. 231 WARWICK AVENUE AND RETURN WITH WARK OFF RAMP AND USING THE SAME ROUTE IN THE OPPOSITE DIRECTION AND PROCE	REET LEFT WICK
12.12		0048109 - KWADABEKA A TO DURBAN		
	JOINING OTTO N TURN LEFT INTO INTO LEOPOLD	/OLEK ROAD, JOIN STAPLETON ROAD, JOI O WEST STREET, TURN LEFT INTO ALIWAL STREET, TO CITY MARKET, UNIVERSITY AN LEFT INTO CANNONGATE ROAD ALONG N3	JRN LEFT INTO NORTH ROAD, TURN RIGHT INTO 3RD AVENUE JOIN DINKELMAN ROAD N M13, JOIN N3 TURN RIGHT INTO WESTERN FREEWAY, TURN RIGHT INTO REY STR STREET, TURN LEFT INTO PINE STREET, TURN RIGHT INTO RUSSEL STREET, TURN L VENUE TURN RIGHT INTO RANK NO. 231 WARWICK AVENUE AND RETURN WITH WARV OFF RAMP AND USING THE SAME ROUTE IN THE OPPOSITE DIRECTION AND PROCE	RÉET LEFT WICK
12.13	2206PC21004R0	0048111 - KWADABEKA D TO DURBAN		
	ROAD, JOIN OTT INTO WEST STR STREET TURN F	FO VOLEK ROAD JOIN STAPLETON ROAD, T REET TURN LEFT INTO ALIWAL STREET TUR RIGHT INTO CITY MARKET UNIVERSITY AVE LEFT INTO CANNONGATE ROAD ALONG N3	A CLINIC TURN RIGHT INTO NORTH ROAD TURN RIGHT INTO 3RD AVENUE JOIN DINKEI TURN LEFT TO M13 JOIN WESTERN FREE WAY, TURN RIGHT INTO GREY STREET TUR RI LEFT INTO PINE STREET, TURN RIGHT INTO RUSSEL STREET TURN LEFT INTO LEC ENUE TURN RIGHT INTO RANK NO.231 WARWICK AVENUE AND RETURN WITH WARWI & OFF RAMP AND USING THE SAME ROUTE IN THE OPPOSITE DIRECTION AND PROCE	RN LEFT OPOLD CK
12.14	2206PC21004R0	0048112 - KWADABEKA KK HOSTEL TO DUF	RBAN	
	ROAD TURN RIG TURN LEFT INTO MARKET, UNIVE	GHT INTO M13 JOIN N3 TURN RIGHT INTO W D ALIWAY STREET TURN LEFT INTO PINE S RSITY AVENUE TURN RIGHT INTO RANK NO	N RIGHT INTO 12TH STREET JOIN DINKELMAN ROAD OTTO VOLEK ROAD JOIN STAPLE VESTERN FREEWAY, TURN RIGHT INTO GREY STREET TURN LEFT INTO WEST STREE STREET, TURN RIGHT INTO RUSSEL STREET, TURN LEFT INTO LEOPOLD STREET, TO 0.231/ WARWICK AVENUE AND RETURN AND RETURN WITH WARWICK AVENUE TURN D USING THE SAME ROUTE PROCEEDING TO KK HOSTEL TAXI RANK.	T CITY
12.15	2206PC2206LS0	0050241 - KWADABEKA D TO DURBAN		
	ROAD, JOIN OTT LEFT INTO WES LEOPOLD STRE WARWICK AVEN PROCEED TO KY	TO VOLEK ROAD, JOIN STAPLETON ROAD, J T STREET, TURN LEFT INTO ALIWAL STREE ET, TURN RIGHT INTO CITY MARKET, UNIVI IUE, TURN LEFT INTO CANNONGATE ROAD WADABEKA D TAXI RANK.	CLINIC TURN RIGHT INTO NORTH ROAD, TURN RIGHT INTO 3RD AVENUE, JOIN DINKLE TURN LEFT TO M13, JOIN N3, WESTERN FREE WAY, TURN RIGHT INTO GREY STREET ET, TURN LEFT INTO PINE STREET, TURN RIGHT INTO RUSSEL STREET, TURN LEFT IN ERSITY AVENUE, TURN RIGHT INTO RANK NO. 231 WARWICK AVENUE AND RETURN V D ALONG N3 OFF RAMP AND USING THE SAME ROUTE IN THE OPPOSITE DIRECTION A	T, TURN NTO WITH
12.16		0050243 - KK HOSTEL TO DURBAN		
	STAPLETON RO STREET, TURN I TO CITY MARKE	AD, TURN RIGHT INTO M13 JOIN N3, ŤURN LEFT INTO AILWAL STREET, TURN LEFT INT T, UNIVERSITY AVENUE, TURN RIGHT INTO	N RIGHT INTO 12TH STREET JOIN DINKELMAN ROAD JOIN OTTO VOLEK ROAD, JOIN RIGHT INTO WESTERN FREEWAY, TURN RIGHT INTO GREY STREET, TURN LEFT INTO TO PINE STREET, TURN RIGHT INTO RUSSEL STREET, TURN LEFT INTO LEOPOLD STF D RANK NO. 231/ WARWICK AVENUE AND RETURN WITH WARWICK AVENUE TURNING NG THE SAME ROUTE PROCEEDING TO KK HOSTEL TAXI RANK.	REET,

		transport	GAZETTE
200		Department:	
		Transport	
	USUNUNE SAME	Province of KwaZulu-Nata	N REGION: ALL
12.17	2206PC2206R40	0048114 - KWADABEKA KK TO WESTN	IEAD
	TURN LEFT INTC RICHMOND ROA AND RETURN AI TURN RIGHT INT INTO LAUGHT S JOIN HILLCLIMB WESTMEAD / BA SHEPSTONE RC OLD MAIN ROAE RIGHT INTO CLA RANK.	D CROMPTON STREET TURN RIGHT II D TURN RIGHT INTO TRAFFORD STR ONG THE SAME ROUTE TO KK TAXI I TO 12TH STREET JOIN DINKELMAN RO TREET TURN LEFT INTO GLENUGIE R ROAD TO MONZA ROAD TO A DESIG KERYFROM KK TAXI RANK TURN LEF IAD TURN RIGHT INTO CROMPTON S RICHMOND ROAD TURN RIGHT INTO ARK ROAD TURN LEFT INTO ALEXAND	TURN RIGHT INTO 12TH STREET, JOIN DINKELMAN ROAD TURN RIGHT INTO SHEPSTONE ROAD NTO LAUTH STREET TURN LEFT INTO GLENUGIE ROAD TURN RIGHT INTO OLD MAIN ROAD, EET JOIN GOODWOOD ROAD TURN LEFT INTO MAHOGANY ROAD TO A DESIGNATED TAXI STOP RANK. (11) KK TO WESTMEAD / METROFILE FROM KK TAXI RANK TURN LEFT INTO NORTH ROAD DAD TURN RIGHT INTO SHEPSTONE ROAD TURN RIGHT INTO CROMPTON STREET TURN RIGHT OAD TURN RIGHT INTO OLD MAIN ROAD RICHMOND ROAD TURN RIGHT INTO TRAFFORD STREET VATED TAXI STOP AND RETURN ALONG THE SAME ROUTE TO KK TAXI RANK. (111) KK TO TINTO NORTH ROAD, TURN RIGHT INTO 3RD AVENUE JOIN DINKELMAN ROAD TURN RIGHT INTO REET TURN RIGHT INTO LAUGHT ROAD, TURN LEFT INTO GLENUGIE ROAD, TURN RIGHT INTO A ALEXANDE ROAD, TURN RIGHT INTO MALCOM ROAD TURN RIGHT INTO CIRCUIT ROAD TURN INTO D ALEXANDE ROAD, TURN LEFT INTO GLENUGIE ROAD, TURN RIGHT INTO D ALEXANDE ROAD, TURN LEFT INTO MALCOM ROAD TURN RIGHT INTO CIRCUIT ROAD TURN I'R ROAD TO A DESIGNATED TAXI STOP AND RETURN ALONG THE SAME ROUTE TO KK TAXI
12.18	2206PC2206RK0	0048107 - KWADABEKA TO PINETOWI	N
	TURN RIGHT IN JOINING MOODI STREET JOIN ST	FO SHEPSTONE ROAD, TURN RIGHT I E STREET, TURN LEFT INTO HILL STF FREET JOIN GLENUGIE ROAD TURN F	EL TURN LEFT INTO NORTH ROAD, TURN LEFT INTO 3RD AVENUE, JOINING DINKELMAN ROAD, NTO CROMPTON STREET, TURN RIGHT INTO UNION LANE, TURN LEFT INTO GLENUGIE ROAD REET, INTO HILL STREET TAXI RANK AND RETURN WITH HILL STREET, TURN LEFT INTO MOODIE IGHT INTO LAUTH STREET, TURN LEFT INTO CROMPTON STREET, TURN LEFT INTO SHEPSTONE FT INTO NORTH ROAD, AND PROCEED TO KWA-DABEKA "A" TAXI RANK.
12.19	2206PC2206RK0	0048110 - KWADABEKA TO PINETOWI	N
	ROAD, TURN RIG JOIN MOODIE S JOIN GLENUGIE	GHT INTO SHEPSTONE ROAD, TURN I TREET, TURN RIGHT INTO HILL STREI ROAD, TURN RIGHT INTO LAUTH STF	BEKA CLINIC TURN RIGHT INTO NORTH ROAD, TURN RIGHT INTO 3RD AVENUE JOIN DINKELMAN RIGHT CROMPTON STREET, TURN RIGHT INTO UNION LANE, TURN LEFT INTO GLENUGIE ROAD ET, INTO HILL TAXI RANK AND RETURN WITH HILL STREET, TURN LEFT INTO MOODIE STREET REET, TURN LEFT INTO CROMPTON STREET, TURN LEFT INTO SHEPTONE ROAD, TURN RIGHT JE LEFT INTO NORTH ROAD AND PROCEED TO KWA-DABEKA "D" TAXI RANK.
12.20	2206PC2206RK0	0048113 - KWADABEKA KK HOSTEL T	O PINETOWN
	RIGHT INTO CRO STREET INTO HI LAUTH STREET	OMPTON STREET TURN RIGHT INTO U	I RIGHT INTO 12TH STREET JOIN DINKELMAN ROAD TURN RIGHT INTO SHEPSTONE ROAD TURN JNION LANE TURN LEFT INTO GLENUGIE ROAD JOIN MOODIE STREET TURN LEFT INTO HILL WITH HILL STREET TURN LEFT INTO MOODIE STREET JOIN GLENUGIE ROAD TURN RIGHT INTO T TURN LEFT INTO SHEPSTONE ROAD TURN RIGHT INTO DUNKELMAN ROAD TURN RIGHT INTO IGHT INTO AND INTO KK TAXI RANK.
12.21	2206PC2206RK0	0050236 - KWADABEKA A TO PINETO	NN
	TURN RIGHT IN JOINING MOODI STREET JOIN GI	TO SHEPSTONE ROAD, TURN RIGHT I E STREET, TURN LEFT INTO HILL STF LENUGIE ROAD TURN RIGHT INTO LA	EL TURN LEFT INTO NORTH ROAD, TURN LEFT INTO 3RD AVENUE JOINING DINKELMAN ROAD, NTO CROMPTON STREET, TURN RIGHT INTO UNION LANE, TURN LEFT INTO GLENUGIE ROAD EET, INTO HILL STREET TAXI RANK AND RETURN WITH HILL STREET, TURN LEFT INTO MODDIE UTH STREET, TURN LEFT INTO CROMPTON STREET, TURN LEFT INTO SHEPSTONE ROAD TURN ITH ROAD, AND PROCEED TO KWA-DABEKA A TAXI RANK.
12.22		0050238 - KWADABEKA D TO PINETO	
	ROAD, TURN RIG ROAD JOIN MOO STREET JOIN GI RIGHT INTO DIN	GHT INTO SHEPSTONE ROAD, TURN I DDIE STREET, TURN RIGHT INTO HILL LENUGIE ROAD, TURN RIGHT INTO LA KELMAN ROAD, TURN LEFT INTO 1ST	ABEKA CLINIC TURN RIGHT INTO NORTH ROAD, TURN RIGHT INTO SRD AVENUE JOIN DINKELMAN RIGHT INTO CROMPTON STREET, TURN RIGHT INTO UNION LANE, TURN LEFT INTO GLENUGIE STREET, INTO HILL TAXI RANK AND RETURN WITH HILL STREET, TURN LEFT INTO MOODIE JUTH STREET, TURN LEFT INTO CROMPTON STREET, TURN LEFT INTO SHEPSTONE ROAD, TURN AVENUE, LEFT INTO NORTH ROAD AND PROCEED TO KWA DABEKA "D" TAXI RANK.
12.23		0050246 - KK HOSTEL TO PINETOWN	
	TURN RIGHT IN HILL STREET IN INTO LAUTH ST	TO CROMPTON STREET, TURN RIGHT TO HILL STREET TAXI RANK AND RET REET, TURN LEFT INTO CROMPTON S	N RIGHT INTO 12TH STREET, JOIN DINKELMAN ROAD, TURN RIGHT INTO SHEPSTONE ROAD, 'INTO UNION LANE, TURN LEFT INTO GLENUGIE ROAD, JOIN MOODIE STREET, TURN LEFT INTO URN WITH HILL STREET, TURN LEFT INTO MOODIE STREET, JOIN GLENUGIE ROAD, TURN RIGHT ITREET, TURN LEFT INTO SHEPSTONE ROAD, TURN RIGHT INTO DINKELMAN ROAD, TURN RIGHT URN RIGHT INTO AND INTO KK TAXI RANK.
12.24	2206PC2206RK0	0050247 - KK HOSTEL TO WESTMEAD	
	TURN LEFT INTO RICHMOND ROA	CROMPTON STREET, TURN RIGHT	TURN RIGHT INTO 12TH STREET, JOIN DINKELMAN ROAD, TURN RIGHT INTO SHEPSTONE ROAD, NTO LAUTH STREET, TURN LEFT INTO GLENUGIE ROAD, TURN RIGHT INTO OLD MAIN ROAD, REET, JOIN GOODWOOD ROAD, TURN LEFT INTO MAHOGANY ROAD TO A DESIGNATED TAXI STOP RANK.
	ROAD, TURN RIG	GHT INTO SHEPSTONE ROAD, TURN F D, TURN RIGHT INTO OLD MAIN ROAE	TURN RIGHT INTO 12TH STREET JOIN DINKELMAN RIGHT INTO CROMPTON STREET, TURN RIGHT INTO LAUGHT STREET, TURN LEFT INTO D, RICHMOND ROAD, TURN RIGHT INTO TRAFFORD STREET JOIN HILLCLIMB ROAD, TO MONZA LONG THE SAME ROUTE TO KK TAXI RANK.
	ROAD, TURN RIG ROAD, TURN RIG INTO CIRCUIT R	GHT INTO SHEPSTONE ROAD, TURN F GHT INTO OLD MAIN ROAD, RICHMON	TURN RIGHT INTO 3RD AVENUE JOIN DINKELMAN RIGHT INTO CROMPTON STREET, TURN RIGHT INTO LAUGHT ROAD, TURN LEFT INTO GLENUGIE D ROAD, TURN RIGHT INTO ALEXANDER ROAD, TURN LEFT INTO MALCOM ROAD, TURN RIGHT , TURN LEFT UNTO ALEXANDER ROAD TO A DESIGNATED TAXI STOP, AND RETURN ALONG THE
12.25	2206RK2206RK0	0050231 - CHARTER SERVICE	
	FROM CLERMON	NT TAXI RANK WITHIN THE PROVINCE	OF KZN ONLY.NO PICKING OR SETTING DOWN OF PASSENGERS EN ROUTE.

		<b>transport</b> Department: Transport Province of KwaZulu-Natal	GAZETTE LGKZNG39-2020-JAN REGION: ALL
12.26	220BGR220BGR	00194094 - EMTSHEBHENI PICK UP POINTS.	
	PICK UP POINT (	ONE.	
		BHENI TAXI RANK ON M25 PROCEED TO P138 LEFT TO KING IAD, JOIN P138, TURN RIGHT TO M25 AND BACK EMTSHEBHI	BHEKUZULU ROAD, PROCEED TO NAMIBIA FROM NAMIBIA BACK TO ENI TAXI RANK.
	PICK UP POINT 1	ΓWO.	
		3HENI TAXI RANK ON M25,STRAIGHT TO P138, LEFT TO DALI ROAD TURN RIGHT TO P138 JOIN M25 BACK TO EMTSHEBH	MENY MAIN ROAD UNTIL EMEPHINI DAM, FROM EMEPHINI DAM BACK TO ENI TAXI RANK.
	PICK UP POINT	THREE.	
		BHENI TAXI RANK ON M25, STRAIGHT TO P138 TURNING AT 25 BACK TO EMTSHEBHENI TAXI RANK.	THE INTERSECTION P138 AND MOLWENI ROAD AT GWALA'S HOUSE BACK

		transport		GAZETTE
5		Department:		LGKZNG39-2020-JAN
-	Allen and State	Transport Province of KwaZulu-Natal		REGION: ALL
	Application Num	<b>1ber:</b> APP0115418		Gazette Number: LGKZNG39-2020-JAN
1)			2)	
3)	Applicant: PMN ID NO. 76031153 Association: MF		4)	Applicant Address: PO BOX12659 MPUMALANGA 3699
5)	Existing Licence ID NO. NOT APP	Holder: NOT APPLICABLE LICABLE	6)	Existing Licence Holder Address: NOT APPLICABLE
7)	Type of applicat	ion: ADD AUTHORISATIONS/ROUTES	8)	Operating Licence Number: LGKZN1503001412
9)	Vehicle Type: M	INIBUS	10)	1 X 15 (SEATED) + 0 (STANDING)
11)	Region: DURBA	N WEST		
12.1	22065P22065Q00	0052034 - MPUMALANGA TAXI RANK TO CATO RIDGE AND A	ABBATOI	<del>.</del>
		NGA TAXI RANK – MEYIWA MAIN ROAD, TURN LEFT 2011 S 123 / EDDY HAGAN, DRIVE INTO CATO RIDGE ABBATTOIR T		TURN RIGHT 74095 STREET, TURN LEFT P385 BECOMING R103/P1- < AND RETURN BACK ON THE SAME ROUTE.
12.2	22065P22065P00	052035 - MPUMALANGA TAXI RANK TO UMLAAS ROAD.		
	P385, TURN LEF ROUTE: GEORG	T R603. EDALE, CATO RIDGE, CAMPERDOWN DESTINATION UMLAA	AS ROAD	TURN LEFT 2011 STREET, TURN RIGHT 74095 STREET, TURN LEFT DGE OFF-RAMP – JOIN R103, TURN RIGHT GEORGEDALE ROAD,
	MEYIWA MAIN R			
12.3	22065P22019O10	0052040 - MPUMALANGA TAXI RANK TO MATATIELE.		
	PIETERMARITZB	I MPUMALANGA TAXI RANK, TURN RIGHT TO MEYIWA ROA URG, AND TURN OFF TO R56 UMLAAS ROAD. ND, IXOPO, UMZIMKHULU, KOSTAD TO OFFLOAD MATATIE		LEFT TO GEORGEDALE ROAD, JOIN R103, N3 TO KET STREET, STATION ROAD, INTO MATATIELE TAXI RANK.
		DM MATATIELE TAXI RANK, STATION ROAD, MARKET ROAD S ROAD, CAMPERDOWN, CATO RIDGE GEORGEDALE TO M		
12.4	22065P22065P00	052043 - MPUMALANGA TO HAMMERSDALE		
	TURN KELY ROA	MPUMALANGA TAXI RANK ON MEYIWA MAIN ROAD, TURN .D, TURN LEFT ANDERSON ROAD ELANGENI INDUSTRIES / INCLUDING EMALANGENI)		1 STREET, TURN RIGHT 74095 STREET, TURN RIGHT P385, RIGHT JRN BACK ON THE SAME ROUTE TO ALL UNITS WITHIN
12.5	22065P2206RK00	0052046 - MPUMALANGA TAXI RANK TO PINETOWN.		
	N3, LEFT M13, P	LANGA TAXI RANK ON MEYIWA MAIN ROAD, TURN LEFT 20 ASS EVERTON, MAYTIME STORES, KLOOF, LEFT TURN OLI . STREET BUS RANK AND RETURN BACK ON THE SAME RO	D MAIN R	ET, TURN RIGHT 74095 STREET, TURN RIGHT P385, TURN RIGHT OAD, RIGHT ANDERSON ROAD, LEFT TURN STANFIELD LANE, ALL UNITS WITHIN MPUMALANGA.
12.6	22065K2206R400	052047 - MPUMALANGA TO WESTMEAD.		
	PASS MARIANHI	LL TOLL PLAZA, LEFT RICHMOND ROAD, LEFT WESTMEAD	ROAD, L	T, TURN RIGHT 74095 STREET, TURN RIGHT P385, TURN RIGHT N3, EFT ALEXANDER ROAD, RIGHT TRAFFORD ROAD, LEFT RICHMOND AND RETURN BACK ON THE SAME ROUTE TO ALL UNITS WITHIN
12.7	22065K2206LS00	052048 - MPUMALANGA TAXI RANK TO DURBAN.		
	PASS MARRIAN	HILL TOLL PLAZA, OR N3, LEFT M13, LEFT OLD MAIN ROAD DRTH, RIGHT INTO BEREA ROAD, INTO WEST STREET, LEF	PINETO	T, TURN RIGHT 74095 STREET, TURN RIGHT P385, TURN RIGHT N3, VN, RIGHT STAPLETON ROAD, LEFT M13, LEFT N3, TURN LEFT INTO RUSSELL STREET AND RANK AT THE INTERSECTION OF RUSSELL
	ALTERNATIVE R	OUTE.		
	TURN SMITH ST		RANK AS	IGHT INTO GREY STREET, BECOMING BROAD STREET, RIGHT ABOVE, RETURN TRIP – FROM RANK AT THE INTERSECTION OF IE ROUTE AS THE FORWARD TRIP.

No.		transport Department:		GAZETTE	
2		Transport Province of KwaZulu-Natal		REGION: ALL	
1)	Application Nur	nber: APP0115444	2)	Gazette Number: LGKZNG39-2020-JAN	
3)	Applicant: SP K ID NO. 7103100	UNENE	2) 4)	Applicant Address: PO BOX 14879 SECTION 4 MADADENI KWA-ZULU NATAL 2951	
5)	Existing Licenc ID NO. NOT APF	e Holder: NOT APPLICABLE PLICABLE	6)	Existing Licence Holder Address: NOT APPLICABLE	
7)		tion: ADD AUTHORISATIONS/ROUTES	8)	Operating Licence Number: LGKZN0103000622	
9) 11)	Vehicle Type: M Region: AMAJU		10)	1 X 15 (SEATED) + 0 (STANDING)	
12.1	FROM N SECTIO CLINIC OR RIGH MUZIKAYISE JU BREWERY VIA V CENTRE. AT RO INGAGANE ROE ROAD. VIA LIGH LEFT AT KIRKLA RANK. RETURN	IT. TURN RIGHT ENTER M SECTION. TURN RIGH NIOR PRIMARY, TURN RIGHT ENTER L SECTION I'RGINIA SUPERMARKET, VIA MADADENI LIGHT BOT TURN RIGHT ENTER MAIN ROAD P483 FRC OT CROSS-OVER INGAGANE RIVER TURN LEFT AND TEXTILE INDUSTRIES EMABHODINI TO N ND STREET, TURN RIGHT AT VOORTREKKER S WITH SAME ROUTE TO MADADAENI TOWNSHIP	R P SECTION ENTER IT AT ROAD INTERSE I STRAIGHT TURN LE INDUSTRIES, VIA BIN M NEWCASTLE TO C AT KEYWAY MOTOR EWCASTLE VIA PRO TREET PROCEED AC	ROAD FROM P1 STOP, VIA POST BOX, TURN LEFT AT STAFFORD CTION VIA DEDANGIFUNDE HIGH SCHOOL, TURN LEFT FT ON ROAD BETWEEN SECTION 7 AND SECTION 6 TO MADADENI IDA HARDWARE MOYOMUHLE TAXI RANK AND COMMUNITY SIZWENI, BUFFALO FLATS AND UTRECHT TO NEWCASTLE AT IS ROBOT INTO ASIPHEPHE ROAD ENTER ALBERT WESSELS TECTION SERVICE TURN RIGHT ALLEN STREET PROCEED TURN ROSS TERMINUS STREET, ENTER APPROVED NEWCASTLE TAXI	
12.2	FROM MADADE COLLEGE, MAG KWASBALI TAVI STRAIGHT TO E INGAGANE ROA (MATUKUSA) RO NEWCASTLE IN	ISTRATE OFFICE. OR FROM MADADENI LIBRAR' ERN (BETWEEN 2 AND 3), TURN LEFT METHODIS P GARAGE, AMAJUBA DISTRICT MUNICIPALITY D INTERSECTION. TURN RIGHT AT THE ROBOT JBOT PROCEED STRAIGHT TO RAILWAY STATIC TO ARBOR PARK TOWN HOUSES, PROCEED ON ER STREET PROCEED ACROSS TERMINUS STF	INTO BEER WHOLES Y, TURN RIGHT TO R ST CHURCH, PROCEE OFFICE, IKHWEZI SE CROSSING INGAGAN NN KARBOCHEM. TUF I ALLEN STREET ENT	SALE, TURN RIGHT AT ROBOT, AND PROCEED TO AMAJUBA OAD INTERSECTION BETWEEN SECTION 2 AND 3, TURN LEFT TO ED TO SECTION 1 CLINIC, KHUZANI SHOPPING CENTRE, PROCEED CTION/POLICE STATION, TURN RIGHT AT ROBOT, TURN RIGHT TO VE RIVER TO MATUKUSA NEW TOWNSHIP AT KEYWAY MOTORS RN LEFT ENTER ROAD N11 AND RIGHT INTO ALLEN STREET TO TER NEWCASTLE. TURN LEFT AT KIRKLAND STREET, TURN RIGHT /ED NEWCASTLE TAXI RANK. RETURN WITH THE SAME ROUTE TO	
12.3	FROM MADADE BHEKUKUPHIW TO KWASBALI T MUNICIPALITY ( ROBOT, ENTER TURN ENTER R N11, TURN RIGH	A RESTAURANT, LEFT AT EHASHINI STOP TO ST AVERN, TURN LEFT AT METHODIST CHURCH, T PFICE, INTO IKHWEZI SECTION, TO MADADENI ROAD 0483 FROM UTRECHT, OSIZWENI TO NEV GHT ALLEN STREET AT KEYWAY MOTORS PRO IT AT ALLEN STREET TO NEWCASTLE, PROCEE STREET, PROCEED ACROSS TERMINUS STREE	AMHLOPHE TO ENYC I JOHN CHURCH, TUI O CLINIC NO.1 AT SE POLICE STATION, TU VCASTLE, TURN RIGI I CEED STRAIGHT, INI D ON ALLEN STREET	DEVENISECTION 3, TURN LEFT VODACOM CONTAINERS TO RN RIGHT TOWARDS SHOPRITE CENTRE, RIGHT AT CLINIC NO.7, CTION 1 TO SECTION1, TURN LEFT AT BP GARAGE, TO AMAJUBA JRN RIGHT AT ROBOT, RIGHT AT INGAGANE INTERSECTION HT AT REYWAY MOTORS TO EMABHODI, PROTECTION SERVICE TO RAILWAY STATION, KARBOCHEM OFF-RAMP TURN LEFT ENTER F, TURN LEFT AT KIRKLAND STREET, TURN RIGHT AT D NEWCASTLE TAXI RANK. RETURN WITH SAME ROUTE TO	
	ENTER N11, TU	T SAME AS ABOVE BUT AT KEYWAY MOTORS F	ROCEED STRAIGHT	TO RAILWAY STATION, TO KARBOCHEM OFF-RAMP, TURN LEFT INTO ARBOR PARK SUBURBS PROCEED ALONG TERMINUS DADENI TOWNSHIP.	
12.4	2202BR2100F500057615 - MADADENI TO NEWCASTLE (TEXTILE INDUSTRY) FROM ZENZELE SHOPPING CENTRE, TURN RIGHT AT MADADENI HOSPITAL, TURN LEFT AT THOKOZA SHOPPING CENTRE, TURN RIGHT AT SCHOOL FOR DEAF, TURN LEFT CLINIC NO.5, SECTION5, VIA NTOBEKO L. P. SCHOOL, TURN LEFT OR RIGHT AMAJUBA COLLEGE, VIA MAGISTRATE OFFICE, VIA POLICE STATION, TURN RIGHT TO INGAGANE INTERSECTION, TURN RIGHT AT THE ROBOT CROSSING INGAGANE RIVER, VIA MATUKUSA NEW TOWNSHIP. AT KEWAY MOTORS (MATUKUSA) ROBOT TURN RIGHT AT INTERSECTION BETWEEN 5 AND 2 TOWARDS BEER WHOLESALE, TURN LEFT AT ROBOT, PROCEED. TURN LEFT AT CLINIC 3 SECTION 3 VIA KWASIBALI TAVERN, TURN LEFT AT METHODIST, VIA SECTION I, VIA AMAJUBA DISTRICT OFFICE, VIA KHUZANI SHOPPING CENTER, LEFT AT BP GARAGE, VIA MAGISTRATE VIA AMAJUBA DISTRICT, VIA IKHWEZI SECTION, TURN RIGHT AT MADADENI POLICE STATION ROBOT, PROCEED STRAIGHT TURN RIGHT INTO P483 ROAD TO MATUKUSA NEW SETTLEMENT (PICK AND DROP) PROCEED STRAIGHT, TURN AT KEWAY MOTORS INTO ASIPHEPHE ROAD PROCEED STRAIGHT ENTER ALBERT WESSELS DRIVE TO NEWCASTLE TEXTILE INDUSTRIES OFFLOAD AND LOAD ALL AROUND TEXTILE INDUSTRIES OR RETURN WITH SAME ROUTE TO MADADENI APPROVED TAXI RANK. PROCEED TURN LEFT AT BP GARAGE VIA MAGISTRATES OFFICE VIA AMAJUBA DISTRICT OFFICE, VIA KHUZANI SHOPPING CENTER, LEFT AT BP GARAGE VIA MAGISTRATE VIA SUBLE TO MADADENI APPROVED TAXI RANK. PROCEED STRAIGHT, TURN AT KEWAY MOTORS INTO ASIPHEPHE ROAD PROCEED STRAIGHT ENTER ALBERT WESSELS DRIVE TO NEWCASTLE TEXTILE INDUSTRIES OFFLOAD AND LOAD ALL AROUND TEXTILE INDUSTRIES OR RETURN WITH SAME ROUTE TO MADADENI APPROVED TAXI RANK. PROCEED STRAIGHT, TURN ER, LEFT AT BP GARAGE VIA MAGISTRATES OFFICE VIA AMAJUBA DISTRICT OFFICE, VIA KHUZANI SHOPPING CENTER, LEFT AT BP GARAGE VIA MAGISTRATES OFFICE VIA AMAJUBA DISTRICT VIA IKHWEZI SECTION, RIGHT AT MADADENI POLICE STATION ROBOT, PROCEED TO NEWCASTLE OR RETURN WITH SAME ROUTE TO APPROVED CHECKERS TAXI RANK.				
12.5	2202BR2100F500057624 - MADADENI TO NEWCASTLE FROM P1 SECTION 7(P) PROCEED STRAIGHT TO KWAMAKHULUKHULU SUPERMARKET, TURN LEFT AT THE CORNER PROCEED STRAIGHT, TURN RIGHT ENGULUBENI OR KUSAKUSA ENTER M-SECTION 7, VIA EYAKHO SHOPPING COMPLEX PROCEED STRAIGHT VIA EKHAMDUZE STORE, TURN LEFT AT LOKOTHWAYO BRICK & TILE SUPPLY, TURN RIGHT AT EKHAMDUZELIQUOR STORE ENTER L SECTION PROCEED, STRAIGHT TURN RIGHT, AT INTERSECTION, ENTER ROAD BETWEEN SECTION 7 (LO AND SECTION 6, TURN LEFT PROCEED STRAIGHT, VIA AMAZULU HIGH SCHOOL, TURN RIGHT, AT INTERSECTION, ENTER ROAD BETWEEN SECTION 7 (LO AND SECTION 6, TURN LEFT PROCEED STRAIGHT, VIA AMAZULU HIGH SCHOOL, TURN RIGHT AT EYETHU MOTORS SPARES. PROCEED STRAIGHT ON ROAD BETWEEN MADADENI HOSPITAL AND SECTION 6, TURN LEFT AT ZENZELE SHOPPING CENTRE ENTER ROAD BETWEEN SECTION 5 MADADENI HOSPITAL, PROCEED STRAIGHT TURN RIGHT ENTER ROAD SECTION 5 AND OPEN VELD, VIA CRIPPLE CENTRE, VIA CIRCUIT OFFICE, VIA AMAJUBA TECHNOLOGY CENTRE PROCEED STRAIGHT TURN LEFT, VIA AMAJUBA COLLEGE, VIA MAGISTRATES OFFICE, VIA MADADENI POLICE STATION PROCEED STRAIGHT ACROSS ROBOT, TURN RIGHT ON P483 ROAD, TO NEWCASTLE, VIA MATUKUSA NEW SETTLEMENT, TURN RIGHT KEYWAY ROBOT ENTER ASIPHEPHE ROAD PROCEED STRAIGHT ENTER ALBERT WESSELS DRIVE, VIA EMABHODINI PROCEED STRAIGHT VIA ENGINE GRAGE, PROCEED STRAIGHT ACROSS 4 WAY STOP TURN RIGHT AT ROBOT INTO FARADAY STREET, VIA KADBRO VEHICLE TESTING ENTER HARDWICK STREET, TURN OR PROCEED STRAIGHT, VIA VLAM CRESCENT TURN RIGHT AT HARDWICK STREET PROCEED STRAIGHT, TURN LEFT KINGS HOTEL ENTER HARDWIG STREET PROCEED STRAIGHT, TURN LEFT. ALLEN STREET PROCEED STRAIGHT, TURN LEFT AT KIRKLAND STREET, TURN RIGHT AT VOORTREKKER STREET PROCEED STRAIGHT, TERMINUS ENTER APPROVED NEWCASTLE TAXI RANK. RETURN SAME ROUTE TO P1 SECTION7.				
12.6	2202BR1205D010057666 - MADADENI TO GERMISTON FROM MADADENI CHECKERS LEFT TO BEER WHOLESALE, TURN RIGHT BETWEEN SECTION 5 AND SECTION 2 TURN RIGHT TO MAJUBA COLLEGE PASS MAGISTRATE OFFICE PROCEED TO TURN RIGHT AT INGAGANE RIVER PROCEED TO MATUKUZA ROBOT PROCEED STRAIGHT TO RAILWAY STATION KARBOCHEM, TURN LEFT ENTER ROAD N11 AND TURN RIGHT INTO ALLEN STREET TO NEWCASTLE LEFT R34 RIGHT R103 RIGHT N3 RIGHT M2 NORTH LEFT TO RAILWAY STREET GERMISTON TAXI RANK AND RETURN.				



## transport Department: Transport

Province of KwaZulu-Natal

## GAZETTE LGKZNG39-2020-JAN

**REGION: ALL** 

12.7 2100F51205S210057657 - NEWCASTLE TO VEREENIGING

FROM NEWCASTLE TAXI RANK EXIT WITH VOLKTREKKER STREET AND TURN LEFT TO 34 KIRKLAND STREET AND TURN LEFT TO 31 ALLEN STREET AND TURN LEFT TO ROAD R34 TURN RIGHT TO R103 AND TURN LEFT TO R51 AND TURN RIGHT TO ROAD N3 AND TURN LEFT R54 TO VEREENIGING ENTER THE GENGHERTZOG STREET TURN RIGHT WITH STADICITY AND TURN LEFT TO UNION STREET AND TURN LEFT TO BEACON FIELD ENTER TO APPROVED VEREENIGING TAXI RANK AND RETURN USING THE SAME ROUTE.

	transport Department: Transport Province of KwaZulu-Natal		GAZETTE LGKZNG39-2020-JAN REGION: ALL		
1)	Application Number: APP0116305	2)	Gazette Number: LGKZNG39-2020-JAN		
3)	Applicant: BGG SIBIYA ID NO. 5404275723087 Association: GLUCKSTADT TAXI OWNERS ASSOCIATION	4)	Applicant Address: P O BOX 24 SWART-MFOLOZI KWAZULU-NATAL 3115		
5)	Existing Licence Holder: NOT APPLICABLE ID NO. NOT APPLICABLE	6)	Existing Licence Holder Address: NOT APPLICABLE		
7)	Type of application: ADD AUTHORISATIONS/ROUTES	8)	Operating Licence Number: LGKZN0803000992		
9)	Vehicle Type: MINIBUS	10)	1 X 15 (SEATED) + 0 (STANDING)		
11)	Region: ZULULAND				
12.1	220B7U1205C410176901 - GLUCKSTADT TO GERMINSTON				
	FROM GLUCKSTADT TAXI RANK P219 PASS TO JOIN R34 AND TURN R BLOOD RIVER R34 PAS UTRECHT,TURN RIGHT TO N11,PROCEED TO I VOLKRUST,TURN RIGHT TO R23 TO P3 TO PAREKOP,PASS PLAT RAN TO BALFOUR TO HEIDELBURG,TURN RIHGT TO N3 AND TURN LEFT TO LEFT JOIN M2 TURN TO REFINERY BOARD TURN LEFT TO JACK STREI RANK AND RETURN TO GLUCKSTADT TAXI RANK.	MAJUBA AND I ND TO STANDE D M43 BARRY	PASS ALONG THE SAME NATIONAL ROAD TO CHARLESTOWN RTON STOP FOR REFRESHMWNTS STAND R23,GRAYLING STAND MARIOUS ROAD VOLSLOORUS TAXI RANK TURN TO N3 AND TURN		

		<b>transport</b> Department: Transport <b>Province of KwaZulu-Natal</b>		GAZETTE LGKZNG39-2020-JAN REGION: ALL
1)	Application Num	<b>1ber:</b> APP0116345	2)	Gazette Number: LGKZNG39-2020-JAN
3)	Applicant: DZ N ID NO. 65102055 Association: IM		4)	Applicant Address: 14 LANGFORD ROAD WESTGATE PMBRUG 3201
5)	Existing Licence ID NO. NOT APP	• Holder: NOT APPLICABLE LICABLE	6)	Existing Licence Holder Address: NOT APPLICABLE
7)	Type of applicat	ion: NEW OPERATING LICENCE	8)	Operating Licence Number: LGKZN0403000024
9)	Vehicle Type: M	INIBUS TAXI	10)	1 X 9-16 (SEATED) + 0 (STANDING)
11)	Region: UMGUN	IGUNDLOVU		
	ROAD, RIGHT IN PIETERMARITZ S RETURN. FROM SLATTER LEFT INTO SUTH RESTRICTION	TO EDENDALE ROAD, RIGHT INTO LONGMARKET ST STREET TO DESTINATION AT SLATTER STREET TAX	REET, (JABU NE I RANK PIETERN O WEST STREET NTEIN ROAD TO	T TAXI RANK, RIGHT INTO LOOP STREET, INTO EDENDALE ROAD, N10 INTO TAXI RANK AT UNIT BB.
12.2	NO FIGNING OF AND DROFFING OF ONTGOTE DETWEEN ONTED AND RANK INFIETERMARTIZEDING CENTRAL.         22069J238QHB00049433 - IMBALI UNIT 18 TO SLATTER STREET PMB         FROM RANK AT IMBALI UNIT 18 ALONG ROAD T3 INTO WILLOWFONTEIN ROAD FROM HERE SAME ROUTE AS ROUTE 1: FROM TAXI RANK AT UNIT BB ALONG N1 ROAD, INTO N10 ROAD, INTO WILLOWFONTEIN ROAD,INTO FJ SITHOLE ROAD, LEFT INTO SUTHERLAND ROAD, RIGHT INTO EDENDALE ROAD, RIGHT INTO LONGMARKET STREET, (JABU NDLOVU STREET), LEFT INTO RETIEF STREET, LEFT INTO PIETERMARITZ STREET TO SLATTER STREET RANK PIETERMARITZBURG.         RETURN         FROM SLATTER STREET RANK INTO PIETERMARITZ STREET TO WEST STREET RANK, INTO WEST STREET, RIGHT INTO LOOP STREET, INTO EDENDALE ROAD LEFT INTO SUTHERLAND, RIGHT INTO FJ SITHOLE INTO WILLOWFONTEIN ROAD INTO T3 TO RANK IN UNIT 18         RESTRICTION SAME RESTRICTION AS IN ROUTE 1.			

		<b>transport</b> Department: Transport Province of KwaZulu-Natal		GAZETTE LGKZNG39-2020-JAN REGION: ALL
1)	Application Nun	nber: APP0116966	2)	Gazette Number: LGKZNG39-2020-JAN
3)	Applicant: IL ME ID NO. 71021555 Association: VR		4)	Applicant Address: P.O BOX 1603 VRYHEID
				3100
5)	Existing Licence ID NO. NOT APP	e Holder: NOT APPLICABLE LICABLE	6)	Existing Licence Holder Address: NOT APPLICABLE
7)	Type of applicat	ion: ADD AUTHORISATIONS/ROUTES	8)	Operating Licence Number: LGKZN0803000601
9)	Vehicle Type: M	INIBUS	10)	1 X 15 (SEATED) + 0 (STANDING)
11)	Region: ZULULA	ND		
12.1	KZN601NS10160 - VRYHEID TO ERMELO FROM VRYHEID TAXI RANK INTO STRECH CRESCENT ROAD, TURN LEFT INTO R69, TURN LEFT INTO P34/4 CONTINUE WITH PAULPIETERSBURGH PROCEED WITH R33 AND TURN LEFT INTO N2,CONTINUE WITH N2 INTO PIET RETIEF, CONTINUE WITH N2 INTO ERMELO, VOORTREKKER (N2) AND TURN LEFT TO BORDER STREET AND STRAIGHT TO THE END OF THAT STREET AND TURN RIGHT, THEN TURN LEFT WITH SLUITER STREET, THEN INTO ERMELO TAXI RANK AND RETURN.			
12.2		LPIETERSBURG PROCEED WITH R33, TURN LEFT INT		OAD TURN LEFT INTO R69 LEFT INTO P34/4 CONTINUE WITH THE E WITH N2 TURN LEFT INTO PIET RITIEF TURN TAXI RANK AND

	Depar Transp			GAZETTE LGKZNG39-2020-JAN REGION: ALL
1)	Application Number: APP	20116982	2)	Gazette Number: LGKZNG39-2020-JAN
3)	Applicant: SS SIBISI ID NO. 5702235711088 Association: GLUCKSTA	DT TAXI OWNERS ASSOCIATION	4)	Applicant Address: P.O BOX 1301 VRYHEID 3100
5)	Existing Licence Holder: ID NO. NOT APPLICABLE	NOT APPLICABLE	6)	Existing Licence Holder Address: NOT APPLICABLE
7)	Type of application: ADD	AUTHORISATIONS/ROUTES	8)	Operating Licence Number: LGKZN0803000910
9)	Vehicle Type: MINIBUS		10)	1 X 15 (SEATED) + 0 (STANDING)
11)	Region: ZULULAND			
12.1	220B7U1205C410176901 - 0	GLUCKSTADT TO GERMINSTON		
	BLOOD RIVER R34 PAS UT VOLKRUST,TURN RIGHT T TO BALFOUR TO HEIDELB	RECHT,TURN RIGHT TO N11,PROCEED TO O R23 TO R23 TO PAREKOP,PASS PLAT RAI URG,TURN RIHGT TO N3 AND TURN LEFT TI FINERY BOARD TURN LEFT TO JACK STRE	MAJUBA AND F ND TO STANDE O M43 BARRY I	DEE ROAD BYPASS,RTI TURN LEFT INTO R33 TURN RIGHT TO PASS ALONG THE SAME NATIONAL ROAD TO CHARLESTOWN ERTON STOP FOR REFRESHMWNTS STAND R23,GRAYLING STAND MARIOUS ROAD VOLSLOORUS TAXI RANK TURN TO N3 AND TURN IT TO RAILWAY STREET AND TURN LEFT TO GERMISTON TAXI

	transport       Department:       Transport       Province of KwaZulu-Natal		GAZETTE LGKZNG39-2020-JAN REGION: ALL
1)	Application Number: APP0116986	2)	Gazette Number: LGKZNG39-2020-JAN
3)	Applicant: PA MASONDO ID NO. 5303280322085 Association: GLUCKSTADT TAXI OWNERS ASSOCIATION	4)	Applicant Address: PO BOX 05 SWAART-MFOLOZI KWAZULU- NATAL 3115
5)	Existing Licence Holder: NOT APPLICABLE ID NO. NOT APPLICABLE	6)	Existing Licence Holder Address: NOT APPLICABLE
7)	Type of application: ADD AUTHORISATIONS/ROUTES	8)	Operating Licence Number: LGKZN0803000724
9)	Vehicle Type: MINIBUS	10)	1 X 15 (SEATED) + 0 (STANDING)
11)	Region: ZULULAND		
12.1	220B7U1205C410176901 - GLUCKSTADT TO GERMINSTON		
	FROM GLUCKSTADT TAXI RANK P219 PASS TO JOIN R34 AND TURN R BLOOD RIVER R34 PAS UTRECHT, TURN RIGHT TO N11, PROCEED TO I VOLKRUST, TURN RIGHT TO R23 TO R23 TO PAREKOP, PASS PLAT RAN TO BALFOUR TO HEIDELBURG, TURN RIHGT TO N3 AND TURN LEFT TO LEFT JOIN M2 TURN TO REFINERY BOARD TURN LEFT TO JACK STREI RANK AND RETURN TO GLUCKSTADT TAXI RANK.	MAJUBA AND F ND TO STANDE D M43 BARRY	PASS ALONG THE SAME NATIONAL ROAD TO CHARLESTOWN ERTON STOP FOR REFRESHMWNTS STAND R23,GRAYLING STAND MARIOUS ROAD VOLSLOORUS TAXI RANK TURN TO N3 AND TURN

	transport Department: Transport Province of KwaZulu-Natal		GAZETTE LGKZNG39-2020-JAN REGION: ALL
1)	Application Number: APP0116987	2)	Gazette Number: LGKZNG39-2020-JAN
3)	Applicant: MP MASONDO ID NO. 5001035563082 Association: GLUCKSTADT TAXI OWNERS ASSOCIATION	4)	Applicant Address: P. O BOX 97 NHLAZATSHE 3116
5)	Existing Licence Holder: NOT APPLICABLE ID NO. NOT APPLICABLE	6)	Existing Licence Holder Address: NOT APPLICABLE
7)	Type of application: ADD AUTHORISATIONS/ROUTES	8)	Operating Licence Number: LGKZN0803001164
9)	Vehicle Type: MINIBUS	10)	1 X 15 (SEATED) + 0 (STANDING)
11)	Region: ZULULAND		
12.1	220B7U1205C410176901 - GLUCKSTADT TO GERMINSTON		
	FROM GLUCKSTADT TAXI RANK P219 PASS TO JOIN R34 AND TURN BLOOD RIVER R34 PAS UTRECHT,TURN RIGHT TO N11,PROCEED T VOLKRUST,TURN RIGHT TO R23 TO P32 TO PAREKOP,PASS PLAT F TO BALFOUR TO HEIDELBURG,TURN RIHGT TO N3 AND TURN LEFT LEFT JOIN M2 TURN TO REFINERY BOARD TURN LEFT TO JACK STF RANK AND RETURN TO GLUCKSTADT TAXI RANK.	O MAJUBA AND F RAND TO STANDE TO M43 BARRY I	PASS ALONG THE SAME NATIONAL ROAD TO CHARLESTOWN RTON STOP FOR REFRESHMWNTS STAND R23,GRAYLING STAND WARIOUS ROAD VOLSLOORUS TAXI RANK TURN TO N3 AND TURN

	<b>transport</b> Department: Transport Province of KwaZulu-Natal		GAZETTE LGKZNG39-2020-JAN REGION: ALL
1)	Application Number: APP0117003	2)	Gazette Number: LGKZNG39-2020-JAN
3)	Applicant: CB SHABALALA ID NO. 7208210677086 Association: NQUTHU DISTRICT PIONEERS TAXI ASSOC.	4)	Applicant Address: PO BOX 436 NQUTHU 3135
5)	Existing Licence Holder: NOT APPLICABLE ID NO. NOT APPLICABLE	6)	Existing Licence Holder Address: NOT APPLICABLE
7)	Type of application: ADD AUTHORISATIONS/ROUTES	8)	Operating Licence Number: LGKZN0203000037
9)	Vehicle Type: MINIBUS	10)	1 X 15 (SEATED) + 0 (STANDING)
11)	Region: UMZINYATHI		
12.1	2207GY1205GJ10047654 - NQUTU TO JOHANNESBURG FROM NQUTHU TAXI RANK R66 PROCEED TO MNYANDU CROSSING LANDMAN, JOINING R68, RIGHT INTO AND LONG N11, BY PASS NEW DAN PIENAAR STREET (R543) INTO AND ALONG R23 TO STANDERT KROG STREET INTO R23 BY PASSING GREYLINGSTAD AND BALFOU VOSLOORUS TAXI RANK AND PROCEED INTO AND ALONG N17 TO AND ALONG N12, PEASE ROAD INTO BARA CITY TAXI RANK AND RE	VCASTLE AND PF ON,PASSING THI JR TOWARDS HE GERMISTON TAX	COCEEDING THROUGH VOLKRUST ALONG JOUBERT STREET INTO ROUGH STANDERTON, ALONG BOTHA STREET, LOMBARD STREET, IDELBERG, TURN RIGHT INTO N3, PROCEED DIRECT INTO I RANK, OFF LOADING ONLY AND PROCEED DIRECT TO M2 INTO
12.2	2207GY1205GJ10047655 - NQUTU TO JOHANNESBURG CBD FROM NQUTU TAXI RANK INTO R34 TO BLOODRIVER, BYPASSING L	JTRECHT,RIGHT	INTO N11 AND PROCEED AS IN ROUTE (JOHANNESBURG)

		<b>transport</b> Department: Transport Province of KwaZulu-Natal		GAZETTE LGKZNG39-2020-JAN REGION: ALL
1)	Application Num	ber: APP0117568	2)	Gazette Number: LGKZNG39-2020-JAN
3)	Applicant: MARC ID NO. 1987/0114 Association: NO		4)	Applicant Address: P.O BOX 959 UVONGO MARGATE 4275
5)	Existing Licence ID NO. NOT APP	Holder: NOT APPLICABLE LICABLE	6)	Existing Licence Holder Address: NOT APPLICABLE
7)	Type of applicati	on: NEW OPERATING LICENCE	8)	Operating Licence Number: NOTAVAILABLE
9)	Vehicle Type: OT	THER	10)	1 X 13 (SEATED) + 0 (STANDING)
11)	Region: UGU-OG	SWINI		
12.1	FROM PORT EDV BAY, GLENMORE TO RAMSGATE R DRIVE, INTO ANE (R620) TO UVONO ANERLEY, UMZU ONTO DUDUDU F RETURN ALONG ANDREW ZONDO MARGARET MNC YENGWA AVENU MASABALALA YE SIMELANE STREI THE N2, LEFT INT ALTERNATIONAL INTERNATIONAL INWARD THE RETURN JOI	MUNSTER, SAN LAMEER AND SOUTHBROOM, INTO AND AI ETIREMENT VILLAGE, INTO AND ALONG WINDSOR ROAD TO JALONG JENKINS STREET TO MARGATE MINI COACH OFFIC 30, ST. MICHAELS ON SEA, SHELLEY BEACH, INTO AND ALC MBE, HIBBERDENE, INTO AND ALONG THE N2, TO TURN OFFI 80AD, RIGHT ONTO THE N2, INTO AND ALONG THE N2, TOURN OFFI 80AD (KINGSWAY) DRIVE), RETURN ALONG THE SAME ROU ADI AVENUE (VICTORIA EMBANKMENT), LEFT INTO SAMOR/ E (MMR AVENUE), LEFT INTO JEFT TAYLOR CRESCENT, TO 10GWA AVENUE), LEFT INTO AND ALONG THE M2 (NIGS STREET), INTO AND ALONG THE M4 (RUTH FIFI 10G KING SHAKA INTERNATIONAL AIRPORT AND PROCEED T 21 MOTORS, INTO ANDREW ZONDO ROAD (KINGSWAY DRIVE AIRPORT AND PROCEED TO RANK AT THE AIRPORT. URNEY IS THE FORWARD JOURNEY IN REVERSE TAKING CC 10E M4 (RUTH FIRST HIGHWAY) BECOMES FLORENCE NZAMA NKMENT)	I, RETL LONG T D MARC SES, INT NOG R1 F AT PE N OFF T AMAN JTE TO A MACH DURBA GWA AX RST HIC O RANI E), RIGH	-
		ROAD, MARGATE TO PRE-ARRANGED PICK UP POINTS WIT	'H IN K	WAZULU-NATAL AND FROM SUCH POINTS TO POINTS WITHIN

	transport Department: Transport Province of KwaZulu-Natal		GAZETTE LGKZNG39-2020-JAN REGION: ALL
1)	Application Number: APP0117572	2)	Gazette Number: LGKZNG39-2020-JAN
3)	Applicant: AND AIRPORT SERVICES CC MARGATE MINI COACH ID NO. 1987/011463/23 Association: NOT AVAILABLE	4)	Applicant Address: P.O BOX 117 MARGATE 4275
5)	Existing Licence Holder: NOT APPLICABLE ID NO. NOT APPLICABLE	6)	Existing Licence Holder Address: NOT APPLICABLE
7)	Type of application: NEW OPERATING LICENCE	8)	Operating Licence Number: NOTAVAILABLE
9)	Vehicle Type: OTHER	10)	1 X 6 (SEATED) + 0 (STANDING)
11)	Region: UGU-OGWINI		
12.1	KZPRERC2808545 - PORT EDWARD TO KING SHAKA INTERNATIONAL AI FROM PORT EDWARD (KFC) INTO AND ALONG THE R61 TO WILD COAS BAY, GLENMORE, MUNSTER, SAN LAMEER AND SOUTHBROOM, INTO A TO RAMSGATE RETIREMENT VILLAGE, INTO AND ALONG WINDSOR RO DRIVE, INTO AND ALONG JENKINS STREET TO MARGATE MINI COACH (R620) TO UVONGO, ST. MICHAELS ON SEA, SHELLEY BEACH, INTO ANN ANERLEY, UMZUMBE, HIBBERDENE, INTO AND ALONG THE N2, TO TUR ONTO DUDUDU ROAD, RIGHT ONTO THE N2, INTO AND ALONG THE N2, RETURN ALONG THE SAME ROUTE TO THE N2, INTO AND ALONG THE N2, RETURN ALONG THE SAME ROUTE TO THE N2, INTO AND ALONG THE SAM MARGARET MNCADI AVENUE (VICTORIA EMBANKMENT), LEFT INTO SA YENGWA AVENUE (MIRA VENUE, LEFT INTO AND ALONG MASABALALA SIMELANE STREET (STANGER STREET), INTO AND ALONG THE M4 (RU THE N2, LEFT INTO KING SHAKA INTERNATIONAL AIRPORT AND PROCE ALTERNATIVELY	T SUN, RETU ND ALONG T AD TO MARG OFFICES, INT D ALONG RIU N OFF AT PE , TURN OFF T N2 TO AMANZ E ROUTE TO MORA MACH T, TO DURBA T, TO DURBA TH FIRST HIG EED TO RANK	THE R620 TO RAMSGATE (BP GARAGE), LEFT INTO SUNNY AVENUE, GATE RETIREMENT VILLAGE IN NORTH DRIVE, ALONG NORTH TO AND ALONG MARINE DRIVE (R620), ALONG MARINE DRIVE 02 TO PORT SHEPSTONE, UMTENTWENI (CALTEX GARAGE) INNINGTON, ONTO THE R102 TO UMDONI, SCOTTBURGH, LEFT THE N2 AT CRAIGIEBURN/UMKOMAAS TURN OFF, INTO UMKOMAAS, ZIMTOTI (ADAMS ROAD TURN OFF) TO KINGSWAY MOTORS IN THE N2, INTO AND ALONG THE N2, INTO AND ALONG THE M4 TO IEL STREET (ALIWAL STREET), INTO AND ALONG MASABALALA N BUS STATION, RETURN ALONG JEFT TAYLOR CRESCENT TO VENUE, RIGHT INTO SOMTSEU ROAD, LEFT INTO STALWART SHWAY, LEFT INTO THE R27 AT UMHLOTI, RIGHT INTO AND ALONG ( AT THE AIRPORT.
	FROM KINGSWAY MOTORS, INTO ANDREW ZONDO ROAD (KINGSWAY I INTERNATIONAL AIRPORT AND PROCEED TO RANK AT THE AIRPORT. INWARD THE RETURN JOURNEY IS THE FORWARD JOURNEY IN REVERSE TAKII ROUTE FROM THE M4 (RUTH FIRST HIGHWAY) BECOMES FLORENCE N (VICTORIA EMBANKMENT) CHARTER SERVICES FROM 5 JENKINS ROAD, MARGATE TO PRE-ARRANGED PICK UP POINT KWAZULU-NATAL AND RETURN.	NG COGNISA IZAMA STREE	INCE OF ONE-WAY STREETS IN THE DURBAN CBD WHERE THE ET (PRINCE ALFRED STREET), TO MARGARET MNCADI AVENUE

		<b>transport</b> Department: Transport Province of KwaZulu-Natal		GAZETTE LGKZNG39-2020-JAN REGION: ALL
1)	Application Nun	nber: APP0117825	2)	Gazette Number: LGKZNG39-2020-JAN
3)	Applicant: ML M ID NO. 56103056 Association: GL		4)	Applicant Address: P. O BOX1340 VRYHEID KWAZULU NATAL
				3100
5)	Existing Licence ID NO. NOT APP	e Holder: NOT APPLICABLE PLICABLE	6)	Existing Licence Holder Address: NOT APPLICABLE
7)	Type of applicat	ion: ADD AUTHORISATIONS/ROUTES	8)	Operating Licence Number: LGKZN0803000397
9)	Vehicle Type: M	INIBUS	10)	1 X 15 (SEATED) + 0 (STANDING)
11)	Region: ZULULA	ND		
12.1	220B7U1205C410	0176901 - GLUCKSTADT TO GERMINSTON		
	BLOOD RIVER R VOLKRUST,TUR TO BALFOUR TO LEFT JOIN M2 T	34 PAS UTRECHT,TURN RIGHT TO N11,PROCEED TO I N RIGHT TO R23 TO R23 TO PAREKOP,PASS PLAT RAN ) HEIDELBURG,TURN RIHGT TO N3 AND TURN LEFT TO	MAJUBA AND I ND TO STANDI O M43 BARRY	DEE ROAD BYPASS,RTI TURN LEFT INTO R33 TURN RIGHT TO PASS ALONG THE SAME NATIONAL ROAD TO CHARLESTOWN RTON STOP FOR REFRESHMWNTS STAND R23, GRAYLING STAND WARIOUS ROAD VOLSLOORUS TAXI RANK TURN TO N3 AND TURN IT TO RAILWAY STREET AND TURN LEFT TO GERMISTON TAXI

		<b>transport</b> Department: Transport Province of KwaZulu-Natal		GAZETTE LGKZNG39-2020-JAN REGION: ALL
1)	Application Nun	nber: APP0118142	2)	Gazette Number: LGKZNG39-2020-JAN
3)	Applicant: MN M ID NO. 62101205 Association: UZ		4)	Applicant Address: 2058 ZOTHI RD MPOPHOMENI TSHIP MERRIVALE KWA-ZULU NATAL 3290
5)	Existing Licence ID NO. NOT APP	e Holder: NOT APPLICABLE PLICABLE	6)	Existing Licence Holder Address: NOT APPLICABLE
7)	Type of applicat	tion: NEW OPERATING LICENCE	8)	Operating Licence Number: NOTAVAILABLE
9)	Vehicle Type: M	INIBUS	10)	1 X 14 (SEATED) + 0 (STANDING)
11) 12.1	Region: UMGUN	IGUNDLOVU 1051237 - MPOPHOMENI TO PIETERMARITZBURG		
12.2	FROM MPOPHOMENI TAXI RANK PROCEED INTO MANDELA HIGHWAY, TURN RIGHT INTO (R617) BOSTON ROAD AND THEN PROCEED TILL TURN RIGHT TO JOIN (N3) FREEWAY (EAST BOUND) AND THEN OPERATE AS PER ROUTE (2) TO MASUKWANE TAXI RANK IN PIETERMARITZBURG. FROM MASUKWANE TAXI RANK, TURN LEFT INTO (M70) CHURCH STREET, TURN LEFT TO JOIN (N3) FREEWAY (WEST BOUND) AND THEN PROCEED TILL HOWICK AND UNDERBERG OFF RAMP, AT THE STOP SIGN, TURN LEFT INTO (R617) BOSTON ROAD AND THEN OPERATE AS PER FORWARD ROUTE BACK TO MPOPHOMENI. NB: RESTRICTED FROM PICKING UP ON FORWARD ROUTE BETWEEN CHATTERTON ROAD AND CHURCH STREET, BUT AT SELGRO CENTRE ALONG BOSHOFF STREET, ONLY PICK UP MPOPHOMENI AND INTENDED PASSENGERS ONLY AND CONVEY THEM TO MASUKWANE TAXI RANK FREE OF CHARGE, BUT PASSENGERS TO BE DROPPED OFF ALONG THE ROUTE, ONLY AT THE TAXI STOPS DESIGNATED BY THE MUNICIPALITY.			
12.2	FROM APPROVE PASS THE FOLL ROAD, TURN RI STORES, TUMBI CHRIS HANI HIG PASS MPOPHON EBUMNANDINI, I FROM WARD 8 ( RANK AND EMH THEN TURN LEF STREET AND TH LEFT INTO GREI INTO MARE STR	OWING LOCATIONS SARMCOL, MIDLANDS HOSPITAL (ENK/ GHT AT TRAFFIC LIGHTS AT MERRIVALE SHELL SERVICE ST .E ROAD, EMAKANINI, N.P.B. AND THEN TURN RIGHT INTO M HWAY THEN TURN LEFT INTO MHLONGO ROAD AT ST. ANN MENI TAXI RANK PROCEED ALONG THE SAME ROAD TILL PA MPOPHOMENI CEMENTARY AND WARD 8 (EMASHINGENI). EMASHINGENI, MPOPHOMENI CEMENTARY AND EBUMNAN LANGENI THEN TURN RIGHT INTO (R617) BOSTON ROAD AN TI INTO MORLING STREET, TURN RIGHT INTO SOMME STRE IEN TURN LEFT INTO MAIN STREET PASS HALFWAY TOYOT, ENDALE SHOPPING CENTRE AND THEN RETURN ALONG MA	AMBINI), ATION, IANDEL/ E TRANS ASS TRAN NDINI OF ID THEN ID THEN ET TAXI A, MINI M	ARD STREET, TURN RIGHT INTO R103 MAIN STREET AND THEN GREENFIELD, ESOKENI AND THEN PROCEED INTO ZEEDERBERG TURN RIGHT INTO R617 BOSTON ROAD AND THEN PASS SATAN A HIGHWAY, TURN RIGHT INTO TAMBO ROAD, TURN LEFT INTO SITS TAXI RANK, TURN RIGHT INTO MANDELA HIGHWAY THEN NSITS TAXI RANK AT ANGLICAN CHURCH THEN PROCEED TO ERATE ALONG MANDELA HIGHWAY TILL PASS MPOPHOMENI TAXI FOLLOW FORWARD ROUTE TILL CROSS UMNGENI BRIDGE AND RANK THEN PROCEED STRAIGHT CROSS HARVARD STREET, BELL JARKET, ROMAN CATHOLIC CHURCH, SUNFIELD AND THEN TURN IET TILL TURN LEFT INTO GUSH AVE AT MINI MARKET, TURN RIGHT O MAIN STREET AND TURN RIGHT INTO MORLING STREET AND
12.3	FROM SOMME S ROUTE (2) TILL ( CENTRE AND PF FROM HILTON C LEFT TO JOIN (N ZEERDERBERG	CEDARA INTERCHANGE AND TURN INTO (R103) OLD HOWIC ROCEED TILL HILTON COLLEGE MAIN ENTRANCE. COLLEGE (MAIN ENTRANCE) PROCEED ALONG (M80) HILTON 13) FREEWAY (WEST BOUND) AND THE PROCEED TILL HOW	K ROAD	T, TURN RIGHT INTO (R103) MAIN STREET AND THEN OPERATE AS AND TURN LEFT INTO (M80) HILTON AVENUE PASS HILTON E TILL TURN RIGHT INTO (R103) OLD HOWICK ROAD AND TURN D UNDERBERG OFF RAMP AT THE STOP SIGN TURN RIGHT INTO UMNGENI BRIDGE AND TURN LEFT INTO MORLING STREET, TURN JTE OF (1.1) TO THE AFFECTED AREAS

		<b>transport</b> Department: Transport Province of KwaZulu-Natal		GAZETTE LGKZNG39-2020-JAN REGION: ALL
1)	Application Nun	nber: APP0118143	2)	Gazette Number: LGKZNG39-2020-JAN
3)	Applicant: BK ZI ID NO. 56063055 Association: UZ		4)	Applicant Address: PO BOX 1030 HOWICK KWA-ZULU NATAL 3290
5)	Existing Licence ID NO. NOT APF	e <b>Holder:</b> NOT APPLICABLE PLICABLE	6)	Existing Licence Holder Address: NOT APPLICABLE
7)	Type of applicat	tion: NEW OPERATING LICENCE	8)	Operating Licence Number: NOTAVAILABLE
9)	Vehicle Type: M	INIBUS	10)	1 X 13 (SEATED) + 0 (STANDING)
11)	Region: UMGUN	IGUNDLOVU	-	
12.1	22068322068T10	051237 - MPOPHOMENI TO PIETERMARITZBURG	4	
12.2	RIGHT TO JOIN FROM MASUKW TILL HOWICK AN ROUTE BACK TO NB: RESTRICTEI BOSHOFF STRE CHARGE, BUT P	(N3) FREEWAY (EAST BOUND) AND THEN OPERATE AS F ANE TAXI RANK, TURN LEFT INTO (M70) CHURCH STREE ID UNDERBERG OFF RAMP, AT THE STOP SIGN, TURN L D MPOPHOMENI. D FROM PICKING UP ON FORWARD ROUTE BETWEEN C	PER ROUTE ET, TURN LE EFT INTO (F HATTERTOM ENGERS ON	INTO (R617) BOSTON ROAD AND THEN PROCEED TILL TURN (2) TO MASUKWANE TAXI RANK IN PIETERMARITZBURG. FT TO JOIN (N3) FREEWAY (WEST BOUND) AND THEN PROCEED (617) BOSTON ROAD AND THEN OPERATE AS PER FORWARD N ROAD AND CHURCH STREET, BUT AT SELGRO CENTRE ALONG LY AND CONVEY THEM TO MASUKWANE TAXI RANK FREE OF HE TAXI STOPS DESIGNATED BY THE MUNICIPALITY.
	PASS THE FOLL ROAD, TURN RIG STORES, TUMBI CHRIS HANI HIG PASS MPOPHON EBUMNANDINI, I FROM WARD 8 ( RANK AND EMH THEN TURN LEF STREET AND TH LEFT INTO GREI INTO MARE STR	OWING LOCATIONS SARMCOL, MIDLANDS HOSPITAL (E 3HT AT TRAFFIC LIGHTS AT MERRIVALE SHELL SERVICI E ROAD, EMAKANINI, N.P.B. AND THEN TURN RIGHT INT HWAY THEN TURN LEFT INTO MHLONGO ROAD AT ST. A MENI TAXI RANK PROCEED ALONG THE SAME ROAD TILL MPOPHOMENI CEMENTARY AND WARD 8 (EMASHINGEN EMASHINGENI), MPOPHOMENI CEMENTARY AND EBUM LANGENI THEN TURN RIGHT INTO (R617) BOSTON ROAD TT INTO MORLING STREET, TURN RIGHT INTO SOMME S' IEN TURN LEFT INTO MAIN STREET PASS HALFWAY TOY ENDALE SHOPPING CENTRE AND THEN RETURN ALONG	ENKAMBINI), E STATION, TO MANDELL ANNE TRAN L PASS TRA NI). INANDINI OF D AND THEN TREET TAXI YOTA, MINI N MAIN STRE	ARD STREET, TURN RIGHT INTO R103 MAIN STREET AND THEN GREENFIELD, ESOKENI AND THEN PROCEED INTO ZEEDERBERG TURN RIGHT INTO R617 BOSTON ROAD AND THEN PASS SATAN A HIGHWAY, TURN RIGHT INTO TAMBO ROAD, TURN LEFT INTO SITS TAXI RANK, TURN RIGHT INTO MANDELA HIGHWAY THEN NSITS TAXI RANK, AT ANGLICAN CHURCH THEN PROCEED TO PERATE ALONG MANDELA HIGHWAY TILL PASS MPOPHOMENI TAXI FOLLOW FORWARD ROUTE TILL CROSS UMNGENI BRIDGE AND RANK THEN PROCEED STRAIGHT CROSS HARVARD STREET, BELL MARKET, ROMAN CATHOLIC CHURCH, SUNFIELD AND THEN TURN TET TILL TURN LEFT INTO GUSH AVE AT MINI MARKET, TURN RIGHT O MAIN STREET AND TURN RIGHT INTO MORLING STREET AND
12.3	22068A22068T10	0051238 - HOWICK TO HILTON COLLEGE		
	ROUTE (2) TILL ( CENTRE AND PF FROM HILTON C LEFT TO JOIN (N ZEERDERBERG	CEDARA INTERCHANGE AND TURN INTO (R103) OLD HO ROCEED TILL HILTON COLLEGE MAIN ENTRANCE. COLLEGE (MAIN ENTRANCE) PROCEED ALONG (M80) HIL 13) FREEWAY (WEST BOUND) AND THE PROCEED TILL H	TON AVENU IOWICK ANI TILL CROSS	T, TURN RIGHT INTO (R103) MAIN STREET AND THEN OPERATE AS AND TURN LEFT INTO (M80) HILTON AVENUE PASS HILTON E TILL TURN RIGHT INTO (R103) OLD HOWICK ROAD AND TURN D UNDERBERG OFF RAMP AT THE STOP SIGN TURN RIGHT INTO UMNGENI BRIDGE AND TURN LEFT INTO MORLING STREET, TURN ITE OF (1) TO THE AFEFCTED APEAS

	transport Department: Transport Province of KwaZulu-Natal		GAZETTE LGKZNG39-2020-JAN REGION: ALL
1)	Application Number: APP0118202	2)	Gazette Number: LGKZNG39-2020-JAN
3)	Applicant: EMONDHLO BUS SERVICE (PTY) LTD ID NO. 2001/023141/07 Association: NOT AVAILABLE	4)	Applicant Address: P O BOX 1878 VRYHEID 3100
5)	Existing Licence Holder: NOT APPLICABLE ID NO. NOT APPLICABLE	6)	Existing Licence Holder Address: NOT APPLICABLE
7)	Type of application: NEW OPERATING LICENCE	8)	Operating Licence Number: NOTAVAILABLE
9)	Vehicle Type: BUS	10)	1 X 36+ (SEATED) + 0 (STANDING)
11)	Region: UTHUKELA		
12.1	KZPRERC2801293 - VARIOUS BUS ROUTES – EMONDHLO BUS SERVICES FROM POINTS SITUATED WITHIN THE BOUNDARIES OF KWAZULU-NATAL FROM POINTS SITUATED WITHIN THE BOUNDARIES OF SOUTH AFRICA T EXCLUSIVE MUTUAL PURPOSE TO ATTEND ONE OR MORE OF THE FOLL (1)WEDDING 2)FUNERAL 3)RELEGIOUS GATHERINGS 4)SPORT MEETINGS 5)PICNICS OR ANY OTHER SIMILAR FORMS OF AMUSEMENT OR RECREA 6)RALLIES AND OR MEETING	. TO POINT O POINT S OWING	

		<b>transport</b> Department: Transport <b>Province of KwaZulu-Natal</b>		GAZETTE LGKZNG39-2020-JAN REGION: ALL
1)	Application Numb	ber: APP0118204	2)	Gazette Number: LGKZNG39-2020-JAN
3)	Applicant: EMON ID NO. 2001/02314 Association: NOT		4)	Applicant Address: P O BOX 1878 VRYHEID 3100
5)	Existing Licence ID NO. NOT APPL	Holder: NOT APPLICABLE ICABLE	6)	Existing Licence Holder Address: NOT APPLICABLE
7)	Type of application	on: NEW OPERATING LICENCE	8)	Operating Licence Number: NOTAVAILABLE
9)	Vehicle Type: BU	S	10)	1 X 36+ (SEATED) + 0 (STANDING)
11)	Region: UTHUKE	LA		
12.1	FROM POINTS SIT FROM POINTS SIT EXCLUSIVE MUTU 1)WEDDING 2)FUNERAL 3)RELEGIOUS GA 4)SPORT MEETING	UATED WITHIN THE BOUNDARIES OF SOUTH AFRICA TO IAL PURPOSE TO ATTEND ONE OR MORE OF THE FOLLO THERINGS GS Y OTHER SIMILAR FORMS OF AMUSEMENT OR RECREAT	to point d point s dwing	S WITHIN THE REPUBLIC OF SOUTH AFRICA AND RETURNING ITUATED WITHIN THE BOUNDARIES OF KWAZULU-NATAL FOR THE

2		<b>transport</b> Department: Transport Province of KwaZulu-Natal		<b>GAZETTE</b> LGKZNG39-2020-JAN REGION: ALL
1)	Application Nun	nber: APP0118205	2)	Gazette Number: LGKZNG39-2020-JAN
3)	Applicant: FB M ID NO. 57120507 Association: UP		4)	Applicant Address: PO BOX 659 HLABISA 3937
5)	Existing Licence ID NO. NOT APP	e Holder: NOT APPLICABLE PLICABLE	6)	Existing Licence Holder Address: NOT APPLICABLE
7)	Type of applicat	ion: NEW OPERATING LICENCE	8)	Operating Licence Number: NOTAVAILABLE
9)	Vehicle Type: M	INIBUS	10)	1 X 15 (SEATED) + 0 (STANDING)
11)	Region: UMKHA	NYAKUDE		
12.1	3.1 FROM HLABI ON TO M4. PROU LEOPOLD STREI UMGENI ROAD T 3.2 FROM HLABI FROM HLABISA TO R102, PROCE PROCEED AND	CEED AND TURN RIGHT TO ARGYLÉ STREET. PROCEEL ET AND TURN RIGHT ON TO WARWICK AVENUE, PROC TO A TAXI RANK AT DURBAN STATION, LOAD AND RETL SA TO DURBAN TO DURBAN TURN RIGHT ON TO R618. PROCEED AND EED STRAIGHT AND TURN LEFT AT MTHUNZINI FILLING TURN LEFT ON TO M4, PROCEED AS MENTIONED ON N	D TURN LEFT EED AND TUF JRN. NKOBIDE CR STATION, TU	ES, TURN RIGHT ONTO N2 PROCEED STRAIGHT AND TURN LEFT ON TO UMGENI ROAD, PROCEED AND TURN RIGHT ONTO RN RIGHT ON TO ALICE STREET, PROCEED STRAIGHT TO JOIN OSSES AND TURN RIGHT ON TO N2. PROCEED AND TURN RIGHT JRN RIGHT AND JOIN N2 FREEWAY AT MTHUNZINI PLAZA, I RANK AT DURBAN STATION LOAD AND RETURN.
12.2		)055200 - HLABISA TO NONGOMA TO NONGOMA TURN LEFT ON TO P235? 2 PROCEED S1		NONGOMA TAXI RANK LOAD AND RETURN.
12.3	21007X22074410	055185 - HLABISA TAXI RANK TO MTUBATUBA TAXI RANK TURN RIGHT TO R618 PROCEED TO MTUBA		URN RIGHT ON TO JOHN ROSS HIGH WAY TO THE TAXI AT
12.4	FROM HLABISA STRAIGHT, TURI		IGERS THEN	THE CROSS ROAD AT NKODIBE, TURN RIGHT ON TO N2, PROCEED PROCEED WITH P517 AND TURN RIGHT ON TO N2, PROCEED AND / RANK AT EMPANGENI LOAD AND RETURN.

		<b>transport</b> Department: Transport <b>Province of KwaZulu-Natal</b>		GAZETTE LGKZNG39-2020-JAN REGION: ALL
1)	Application Num	ber: APP0118207	2)	Gazette Number: LGKZNG39-2020-JAN
3)	Applicant: EMON ID NO. 2001/0231 Association: NOT		4)	Applicant Address: P O BOX 1878 VRYHEID 3100
5)	Existing Licence ID NO. NOT APPL	Holder: NOT APPLICABLE ICABLE	6)	Existing Licence Holder Address: NOT APPLICABLE
7)	Type of application	on: NEW OPERATING LICENCE	8)	Operating Licence Number: NOTAVAILABLE
9)	Vehicle Type: BU	S	10)	1 X 36+ (SEATED) + 0 (STANDING)
11)	Region: UTHUKE	LA		
12.1	FROM POINTS SI FROM POINTS SI EXCLUSIVE MUTU 1)WEDDING 2)FUNERAL 3)RELEGIOUS GA 4)SPORT MEETIN	FUATED WITHIN THE BOUNDARIES OF SOUTH AFRICA TO JAL PURPOSE TO ATTEND ONE OR MORE OF THE FOLLO THERINGS GS Y OTHER SIMILAR FORMS OF AMUSEMENT OR RECREAT	to point d point s dwing	S WITHIN THE REPUBLIC OF SOUTH AFRICA AND RETURNING ITUATED WITHIN THE BOUNDARIES OF KWAZULU-NATAL FOR THE

	transport Department: Transport Province of KwaZulu-Natal		GAZETTE LGKZNG39-2020-JAN REGION: ALL
1)	Application Number: APP0118208	2)	Gazette Number: LGKZNG39-2020-JAN
3)	Applicant: EMONDHLO BUS SERVICE (PTY) LTD ID NO. 2001/023141/07 Association: NOT AVAILABLE	4)	Applicant Address: P O BOX 1878 VRYHEID 3100
5)	Existing Licence Holder: NOT APPLICABLE ID NO. NOT APPLICABLE	6)	Existing Licence Holder Address: NOT APPLICABLE
7)	Type of application: NEW OPERATING LICENCE	8)	Operating Licence Number: NOTAVAILABLE
9)	Vehicle Type: BUS	10)	1 X 36+ (SEATED) + 0 (STANDING)
11)	Region: UTHUKELA		
12.1	KZPRERC2801293 - VARIOUS BUS ROUTES – EMONDHLO BUS SERVICES FROM POINTS SITUATED WITHIN THE BOUNDARIES OF KWAZULU-NATAI FROM POINTS SITUATED WITHIN THE BOUNDARIES OF SOUTH AFRICA T EXCLUSIVE MUTUAL PURPOSE TO ATTEND ONE OR MORE OF THE FOLL 1)WEDDING 2)FUNERAL 3)RELEGIOUS GATHERINGS 4)SPORT MEETINGS 5)PICNICS OR ANY OTHER SIMILAR FORMS OF AMUSEMENT OR RECREA 6)RALLIES AND OR MEETING	fo point s .owing	

N.		transport		CAZETTE
23		transport		GAZETTE
2		Transport		LGKZNG39-2020-JAN
	ANSIEUKUNE SANK	Province of KwaZulu-Natal		REGION: ALL
1)	Application Nur	nber: APP0118212	2)	Gazette Number: LGKZNG39-2020-JAN
3)	Applicant: NV H ID NO. 55050108		4)	Applicant Address: PRIVATE BAG 11196
		JLAMEHLO TAXI OWNERS ASSOCIATION		UMZINTO
5)	Existing Licenc	e Holder: NOT APPLICABLE	6)	4200 Existing Licence Holder Address:
,	ID NO. NOT APP		•,	NOT APPLICABLE
_	Type of applicat	tion: NEW OPERATING LICENCE	0)	Operating License Number 1260922
7) 9)	Vehicle Type: N		8) 10)	Operating Licence Number: 1360823 1 X 15 (SEATED) + 0 (STANDING)
11)	Region: UGU-O		10)	
12.1	22066O2206SW	10055314 - UMZINTO TO UMKOMAAS		
	TRAVELLING AL	ONG THE SAME ROAD, TURN RIGHT INTO ROAD	NUMBER P78. CON T INTO ROBINSON	DAWE JUNCTION AND PROCEED ONTO AMAHLONGWA AREA STILL ITINUE ALONG AND PASS CRAIGIEBURN AND ON ARRIVAL AT STREET AND THEN LEFT INTO BISSET STREET AND PARK IN THE
				G MACLEAN STREET THEN JOIN ROAD NUMBER P78 AND DRIVE
12.2	22067421004R10	0055280 - MKHUNYA TO DURBAN		
	FROM PICK-UP SUCH AS D965, POINT.	POINTS IN SETTLEMENTS SUCH AS VISHAVISHA, D970, D1101, ETC PROCEED ALONG INTO RAD NU	MOSHANA, CHIBIN JMBER P77 THEN I	NI TAXI RANK ETC., DRIVE ALONG MARKED AND UNMARKED ROADS DRIVE ALONG AS STATED IN ROUTE 2 ABOVE TO THE DESTINATION
			TATED IN THE REV	ERSE ROUTE2 ABOVE THEN PROCEED BACK TO THE DIFFERENT
12.3	22067422066O0	0055312 - MKHUNYA TO UMZINTO		
	OF P197/ 3 AND	P188 THEN PROCEED ALONG P197/ 3 UNTIL ARR		EED ALONG P197/ 3 TURN BACK AT AMANDAWE JUCTION CORNER JATION POINT.
	REVERSE ROUT	FE:   RANK IN UMZINTO DRIVE BACKWARDS THEN PR	ROCEED ALONG TO	O ALL THE PICK-UP POINTS.
12.4	22067422066O0	0055313 - JONNY TO UMZINTO		
	POINTS.		D ROADS PROCEE	ED ALONG P197/ 3 THEN FOLLOW THE ROUTE TO THE DESTINATION
	REVERSE ROUT	REVERSE ROUTE THEN PROCEED ALONG TO AL	L THE PICK-UP PO	INTS.
12.5	22067422066V10	0055288 - TSHEKOMBE TO UMZINTO		
	UNMARKED RO RANK THEN DR PF P197/3 AND I	ADS SUCH AS D1109, D1068, D1069, ETC, PROCEE IVE ALONG ROAD NUMBER P77/0 AND JOIN ROAD	ED ALONG ROAD N NUMBER P197/3 N RTING TO UMZINTO	NDLAKAPHELI, ETC, THEN TRAVEL ALONG MARKED AND JUMBER P77 AND PICK-UP PASSENGERS AT EMSAHWENI TAXI WHICH LEADS TO AMANDAWE JUCTION TAXI RANK AT THE CORNEF D. DRIVE ALONG P197 /3 BECOMING MAIN ROAD IN UMZINTO AND HEN RIGHT INTO THE TAXI RANK IN UMZINTO.
	REVERSE ROUT			
	ROUTE.		IMING ROAD NUME	BER P197 /3 THEN DRIVE BACKWARDS USING THE SAME FORWARD
12.6	2206742206LS10	0055286 - JONNY RURAL TO DURBAN		
	P77 AND DRIVE	ALONG AS STATED IN ROUTE 2 ABOVE TO THE D		TWO STICKS ROAD, ETC. AND PROCEED ALONG ROAD NUMBER ITS.
	IN ROUTE 4 BAC	NUMBER 68A IN DURBAN DRIVE BACKWARDS AS CK TO ALL THE PICK-UP POINTS.	-	EVERSE ROUTE 2 ABOVE THEN FOLLOW THE DIRECTION AS GIVEN
12.7		0055290 - VULINDLELA RURAL AREA TO UMKOMA		
	D736, ETC THEN EMSAHWENI TA /3 THEN LEFT II	N PROCEED ALONG CROWDER MAIN ROAD AND / XI RANK THEN DRIVE BACKWARDS ALONG THE S	OR D1112 TOWAR SAME ROADS. FRO T THEN RIGHT INT	LONG MARKED AND UNMARKED ROADS SUCH AS D963, D152, IDS DUDUDU PICK-UP PASSENGERS AT TSHENKOMBE AREA AND DM CROWDER MAIN ROAD TURN RIGHT INTO ROAD NUMBER P197 O ROBINSON STREET AND LEFT INTO BISSET STREET THEN PARK ANK.
	EITHER TURN R	AS TAXI RANK JOIN PATTERSON STREET BECOM		REET AND THEN PROCEED ALONG JOINING ROAD NUMBER P78 MBER P78 AND TURN RIGHT INTO P197/ 3 THEN JOIN CROWDER
12.8	2206LS2206LS0 ROUTE.	0055321 - FROM VULAMEHLO TAXI RANK TO POIN	IT WITHIN THE KZN	N ONLY. NO PICKING UP OR SETTING DOWN OF PASSENGERS EN
L	1			

		transport		GAZETTE
22		Department:		
A		Transport		LGKZNG39-2020-JAN
	STATING SALVE	Province of KwaZulu-Natal		REGION: ALL
12.9	2206SH2209WC	0055319 - SCOTTBURGH TO ISIPINGO		
	UMKOMAAS THE RYNE TURN LEF AMAHLONGWA DIRECTION AS I	EN IIFRACOMBE AND CONTINUED ALON T INTO R102 SCOTTBURGH BECOMING AREA THEN TURN RIGHT INTO P78 AND N ROUTE 1 ABOVE. ALONG N2 FREEWA FON ROAD AND LEFT AGAIN INTO OLD	9 P188 DRIVE STRAIGHT AND TURN RIGHT INTO D LEFT INTO N2 FREEWAY NORTH TOWARDS A	N 1 OR ALTERNATIVELY, ALONG ON R102 PARK O ROAD NUMBER P197/ 3 PASSING MANZIMTOTI THEN FOLLOW THE SAME TON WEST) RIGHT INTO WILCOX ROAD M35 LEFT
	REVERSE ROUT	E.		
	FROM ISIPINGO INTO OLD MAIN REVERSE.	TAXI RANK PROCEED ONTO ALEXAND ROAD AND THEN RIGHT INTO PROCPE	ER AVENUE AND LEFT INTO THOMAS AVENUE CTON ROAD AND DRIVE BACK TO THE STARTI	THEN RIGHT INTO INWABI ROAD AND TURN LEFT NG POINT USING THE SAME FORWARD ROUTE IN
12.10	2206SL2206LS10	055295 - AMANDAWE TO DURBAN		
	FROM AMANDAN STATED ABOVE		NG R102 / P188 TURN LEFT INTO N2 FREEWAY	TOWARDS NORTH AND DRIVE ALONG AS
	FREEWAY NORT ALTERNATIVELY DROM AMANDAY	VE JUNCTION TAXI RANK PROCEED AL TH AND THEN PROCEED AS STATED IN ':		O ROAD NUMBER P78 THEN LEFT INTO N2
12.11	2206SL2206LS10	055308 - AMANDAWE TO DURBAN		
			NG P188 BECOMING R102 SCOTTSBURGH DIR RIVE TO THE DESTINATION POINTS USING TH	
	ALTERNATIVELY	<b>′</b> .		
	STATED ABOVE STREET, TURN I ALONG AND FOI REVERSE ROUT TAKE AN OFF RA	IN ROUTE 1 CARRY ON WITH P78 BECC LEFT INTO MOODIE STREET THE RIGH LOW THE SAME FORWARD ROUTE IN E FROM RANK NUMBER 68A IN DURBA AMP AT UMKOMAAS AND JOIN P78 THE	DMING MACLEAN STREET THEN TURN RIGHT II 1 INTO R102 FROM SCOTTBURGH. AFTER PAS 1 ABOVE.	
12.12	2206SL2206SH0	0055297 - AMANDAWE TO SCOTTBURG	н	
	THEN PARK IN T REVERSE ROUT FOR PURPOSE ( STREET TRAFFI FORWARS ROU PARK RYNE, PR	HE TAXI RANK IN SCOTTBURGH. E: DF SETTING DOWN PASSENGERS WHC C CIRCLE THEN DRIVE BACK INTO AIR IC IN REVERSE, AS STATED ABOVE IN	DSE DESTINATION POINTS IS PARK RYNE, PRO TH STREET AND DRIVE STRAIGHT THEN TURN 12. THE DIRECTION WILL LEAD BACK TO THE S STRAIGHT INTO PARK RYNE TAXI RANK ON TH	STARTING POINT IN AMANDAWE JUNCTION. TO
12.13	2206SP2206SH1	0055299 - AMAHLONGWA TO SCOTTBU	RGH	
	LEFT INTO ROAI DESTINATION P REVERSE ROUT	D NUMBER P188 BECOMING R102 SCO DINTS E:	A ALONG ALL UNMARKED ROADS WHICH LEAD ITBURGH DIRECTION THEN FOLLOW THR ROU	
		WERE USE IN 12 ABOVE.		

		transport		GAZETTE
22		Department:		LGKZNG39-2020-JAN
		Transport		REGION: ALL
	SNAME SNAME	Province of KwaZulu-Natal		
12.14	2206SW21004R0	00055270 - UMKOMAAS TO DURBAN		
	CONTINUE AND		TERSON STREET BECOMING HARVEY ROAD TU IRGH, AND PROCEED STRAIGHT ALONG R102 N OWARDS NORTH.	
	ALTERNATIVEL	Υ.		
	RIGHT INTO N2 PASSENGERS A	ON RAMP PROCEED ALONG N2 FREEWA T A DESIGNATED AREA DRIVE BACK TO FT AGAIN INTO ADAMS ROAD IN AMANZII	EN ROUTE CONTINUE ALONG R102. TURN LEFT Y THEN LEFT INTO SEADOONE ROAD DOONSID N2 FREEWAY NORTHWADS. TURN LEFT INTO A NTOTI. TURN RIGHT INTO KINGSWAY R102 AND	E OFF RAMP AFTER SETTING DOWN DAMS ROAD OFF RAMP AND LEFT INTO LEWIS
	ALTERNATIVEL	<i>Ι</i> ,		
	HEATHER ROAD	) AND LEFT AGAIN INTO DICKENS ROAD ARRIVAL AT PROSPECTON TURN LEFT IN M35 AND THEN TURN RIGHT INTO PROSF	2 KINGSWAY AND THEN PROCEED ALONG R102 THEN RIGHT INTO N2 FREEWAY NORTHWARDS TO JOYNER ROAD BECOMING JEFFELS ROAD A YECTON ROAD THEN LEFT INTO N2 FREEWAY N	AND CONTINUED DRIVING ALONG THE AND PROCEED ALONG THEN TURN RIGHT INTO
	ALTERNATIVEL	Υ.		
		D PROSPECTON ROAD AND RIGHT INTO TH COAST ROAD TOWARDS MEREBANK	OLD MAIN ROAD AND RIGHT INTO PRINCE MCW THEN DURBAN.	AYIZENI DRIVE. TURN RIGHT INTO M30 THEN
	ALTERNATEVE	_Y,		
	JOIN M4 INKOSI	ALBERT LUTHULI AND CONTINUE DRIVIN	INTO RANA ROAD THEN THEN LEFT INTO R102 T NG ALONG M4, OR TURN LEFT INTO AN OFF RAM IGHT INTO R102 SOUTH COAST ROAD THEN CA	<b>MP NEAR CLAIRWOOD HORSE RACE COURSE</b>
	ALTERNATIVEL	1,		
	INTO BALFOR R R102 EITHER.	OAD BECOMING JACOBS ROAD THEN RI	TURN LEFT INTO M4 INKOSI ALBERT OR PRECE GHT INTO M4 ON RAMP AND DRIVE ALONG TOW	VARDS DURBAN. ALONG SOUTH COAST ROAD
	AND FINALLY T	JRN RIGHT INTO BEREA AND JOIN WEST		
		7 RIGHT ON M5 TOWARDS UMBILO DIRE	OON WARF THEN JOIN MYDON ROAD AND TURN CTION AGAIN INTO UMBILO ROAD BECOMING TH	
12.15	2206SW2206LS0	0055277 - DUDUDU TO DURBAN		
	NUMBER P77 B		M ALL MAIN SUCH AS D1112 AND OTHER UNMAF 3 TURN RIGHT INTO ROAD NUMBER P78 THEN L	
	ALTERNATIVEL ALONG P197/3		N2 FREEWAY NORTH AND PROCEED AS STATE	ED IN ROUTE 1 ABOUVE.
	NUMBER P188 (	68A IN DURBAN DRIVE BACKWARDS AS	STATED ABOVE ROUTE 1 THEN ALONG N2 FREE ND JOIN ROAD NUMBER P78 TOWARDS THE LEI	
12.16	2206SW2209WC	00055311 - UMKOMAAS TO UMGABABA.		
			TERSON STREET BECOMING HARVEY STREET DNG PASSING IIFRACOMBE THEN ARRIVE AT UN	
	REVERSE ROUT FROM A TAXI RA		'E ALONG BACK TO THE STARTING POINT.	

	transport Department: Transport Province of KwaZulu-Natal		GAZETTE LGKZNG39-2020-JAN REGION: ALL
1)	Application Number: APP0118218	2)	Gazette Number: LGKZNG39-2020-JAN
3)	Applicant: EMONDHLO BUS SERVICE (PTY) LTD ID NO. 2001/023141/07 Association: NOT AVAILABLE	4)	Applicant Address: P O BOX 1878 VRYHEID 3100
5)	Existing Licence Holder: NOT APPLICABLE ID NO. NOT APPLICABLE	6)	Existing Licence Holder Address: NOT APPLICABLE
7)	Type of application: NEW OPERATING LICENCE	8)	Operating Licence Number: NOTAVAILABLE
9)	Vehicle Type: BUS	10)	1 X 36+ (SEATED) + 0 (STANDING)
11)	Region: UTHUKELA		
12.1	KZPRERC2801293 - VARIOUS BUS ROUTES – EMONDHLO BUS SERVICES FROM POINTS SITUATED WITHIN THE BOUNDARIES OF KWAZULU-NATAI FROM POINTS SITUATED WITHIN THE BOUNDARIES OF SOUTH AFRICA T EXCLUSIVE MUTUAL PURPOSE TO ATTEND ONE OR MORE OF THE FOLL 1)WEDDING 2)FUNERAL 3)RELEGIOUS GATHERINGS 4)SPORT MEETINGS 5)PICNICS OR ANY OTHER SIMILAR FORMS OF AMUSEMENT OR RECREA 6)RALLIES AND OR MEETING	L TO POINT TO POINT S OWING	S WITHIN THE REPUBLIC OF SOUTH AFRICA AND RETURNING

		<b>transport</b> Department: Transport Province of KwaZulu-Natal		GAZETTE LGKZNG39-2020-JAN REGION: ALL
1)	Application Nun	nber: APP0118231	2)	Gazette Number: LGKZNG39-2020-JAN
3)	Applicant: EMO ID NO. 2001/023 Association: NC		4)	Applicant Address: P O BOX 1878 VRYHEID 3100
5)	Existing Licence ID NO. NOT APF	e Holder: NOT APPLICABLE LICABLE	6)	Existing Licence Holder Address: NOT APPLICABLE
7)	Type of applicat	ion: NEW OPERATING LICENCE	8)	Operating Licence Number: NOTAVAILABLE
9)	Vehicle Type: B	R	10)	1 X 36+ (SEATED) + 0 (STANDING)
11)	Region: UTHUK	ELA		
12.1	FROM POINTS S FROM POINTS S EXCLUSIVE MUT 1)WEDDING 2)FUNERAL 3)RELEGIOUS G 4)SPORT MEETI	ITUATED WITHIN THE BOUNDARIES OF SOUTH AFRIC TUAL PURPOSE TO ATTEND ONE OR MORE OF THE F ATHERINGS NGS NY OTHER SIMILAR FORMS OF AMUSEMENT OR REC	ATAL TO POINT SI CA TO POINT SI OLLOWING	S WITHIN THE REPUBLIC OF SOUTH AFRICA AND RETURNING TUATED WITHIN THE BOUNDARIES OF KWAZULU-NATAL FOR THE

	transport Department: Transport Province of KwaZulu-Natal		GAZETTE LGKZNG39-2020-JAN REGION: ALL
1)	Application Number: APP0118251	2)	Gazette Number: LGKZNG39-2020-JAN
3)	Applicant: EMONDHLO BUS SERVICE (PTY) LTD ID NO. 2001/023141/07 Association: NOT AVAILABLE	4)	Applicant Address: P O BOX 1878 VRYHEID 3100
5)	Existing Licence Holder: NOT APPLICABLE ID NO. NOT APPLICABLE	6)	Existing Licence Holder Address: NOT APPLICABLE
7)	Type of application: NEW OPERATING LICENCE	8)	Operating Licence Number: NOTAVAILABLE
9)	Vehicle Type: BUS	10)	1 X 36+ (SEATED) + 0 (STANDING)
11)	Region: UTHUKELA		
12.1	KZPRERC2801293 - VARIOUS BUS ROUTES – EMONDHLO BUS SERVICES FROM POINTS SITUATED WITHIN THE BOUNDARIES OF KWAZULU-NATAL FROM POINTS SITUATED WITHIN THE BOUNDARIES OF SOUTH AFRICA T EXCLUSIVE MUTUAL PURPOSE TO ATTEND ONE OR MORE OF THE FOLL 1)WEDDING 2)FUNERAL 3)RELEGIOUS GATHERINGS 4)SPORT MEETINGS 5)PICNICS OR ANY OTHER SIMILAR FORMS OF AMUSEMENT OR RECREA 6)RALLIES AND OR MEETING	_ TO POINT TO POINT S OWING	S WITHIN THE REPUBLIC OF SOUTH AFRICA AND RETURNING

		<b>transport</b> Department: Transport Province of KwaZulu-Natal		<b>GAZETTE</b> LGKZNG39-2020-JAN REGION: ALL
1)	Application Nun	nber: APP0118352	2)	Gazette Number: LGKZNG39-2020-JAN
3)	Applicant: EMO ID NO. 2001/023 Association: NC		4)	Applicant Address: P O BOX 1878 VRYHEID 3100
5)	Existing Licence ID NO. NOT APP	e Holder: NOT APPLICABLE LICABLE	6)	Existing Licence Holder Address: NOT APPLICABLE
7)	Type of applicat	ion: NEW OPERATING LICENCE	8)	Operating Licence Number: NOTAVAILABLE
9)	Vehicle Type: B	e	10)	1 X 36+ (SEATED) + 0 (STANDING)
11)	Region: UTHUK	ELA		
12.1	FROM POINTS S FROM POINTS S EXCLUSIVE MUT 1)WEDDING 2)FUNERAL 3)RELEGIOUS G 4)SPORT MEETII	ITUATED WITHIN THE BOUNDARIES OF SOUTH AFRICA 'UAL PURPOSE TO ATTEND ONE OR MORE OF THE FOL ATHERINGS NGS NY OTHER SIMILAR FORMS OF AMUSEMENT OR RECRE	AL TO POINTS TO POINT SI LOWING	S WITHIN THE REPUBLIC OF SOUTH AFRICA AND RETURNING TUATED WITHIN THE BOUNDARIES OF KWAZULU-NATAL FOR THE

	<b>transport</b> Department:         Transport         Province of KwaZulu-Natal		GAZETTE LGKZNG39-2020-JAN REGION: ALL
1)	Application Number: APP0118368	2)	Gazette Number: LGKZNG39-2020-JAN
3)	Applicant: EMONDHLO BUS SERVICE (PTY) LTD ID NO. 2001/023141/07 Association: NOT AVAILABLE	4)	Applicant Address: P O BOX 1878 VRYHEID 3100
5)	Existing Licence Holder: NOT APPLICABLE ID NO. NOT APPLICABLE	6)	Existing Licence Holder Address: NOT APPLICABLE
7)	Type of application: NEW OPERATING LICENCE	8)	Operating Licence Number: NOTAVAILABLE
9)	Vehicle Type: BUS	10)	1 X 36+ (SEATED) + 0 (STANDING)
11)	Region: UTHUKELA		
12.1	KZPRERC2801293 - VARIOUS BUS ROUTES – EMONDHLO BUS SERVICES FROM POINTS SITUATED WITHIN THE BOUNDARIES OF KWAZULU-NATAL FROM POINTS SITUATED WITHIN THE BOUNDARIES OF SOUTH AFRICA T EXCLUSIVE MUTUAL PURPOSE TO ATTEND ONE OR MORE OF THE FOLL 1)WEDDING 2)FUNERAL 3)RELEGIOUS GATHERINGS 4)SPORT MEETINGS 5)PICNICS OR ANY OTHER SIMILAR FORMS OF AMUSEMENT OR RECRE/ 6)RALLIES AND OR MEETING	fo point s .owing	

	transpor Department: Transport Province of Kwa			GAZETTE LGKZNG39-2020-JAN REGION: ALL
1)	Application Number: APP0118690		2)	Gazette Number: LGKZNG39-2020-JAN
3)	Applicant: ME ZULU ID NO. 5401245433086 Association: VRYHEID TAXI ASSOCIA	ATION	4)	Applicant Address: P O BOX 9511 VRYHEID KWAZULU-NATAL
5)	Existing Licence Holder: NOT APPLIC ID NO. NOT APPLICABLE	ABLE	6)	3100 Existing Licence Holder Address: NOT APPLICABLE
7)	Type of application: ADD AUTHORISA	TIONS/ROUTES	8)	Operating Licence Number: LGKZN0803001401
9)	Vehicle Type: MINIBUS		10)	1 X 13 (SEATED) + 0 (STANDING)
11)	Region: ZULULAND			
12.1	THE SAME ROAD AND JOIN CHURCH ST	IEID PLAZAFROM BHEKUZULU <sup>-</sup> REET,CONTINUE WITH SAME R	ROAD AND TU	TO R69, TURN RIGHT INTO STRETCH CRESCENT , CONTINUE WITH RN LEFT INTO WEST STREET, CONTINUE WITH THE SAME ROAD NRIGHT INTO STRETCH CRESCENT AND TURN LEFT INTO

	<b>transport</b> Department:         Transport         Province of KwaZulu-Natal		GAZETTE LGKZNG39-2020-JAN REGION: ALL
1)	Application Number: APP0118693	2)	Gazette Number: LGKZNG39-2020-JAN
3)	Applicant: ME ZULU ID NO. 5401245433086 Association: VRYHEID TAXI ASSOCIATION	4)	Applicant Address: P O BOX 9511 VRYHEID KWAZULU-NATAL
			3100
5)	Existing Licence Holder: NOT APPLICABLE ID NO. NOT APPLICABLE	6)	Existing Licence Holder Address: NOT APPLICABLE
7)	Type of application: ADD AUTHORISATIONS/ROUTES	8)	Operating Licence Number: LGKZN0803001359
9)	Vehicle Type: MINIBUS	10)	1 X 15 (SEATED) + 0 (STANDING)
11)	Region: ZULULAND		
12.1	2207J62207J500047989 - BHEKUZULU TO VRYHEID FROM BHEKUZULU TAXI RANK TO VRYHEID PLAZAFROM BHEKUZUL THE SAME ROAD AND JOIN CHURCH STREET, CONTINUE WITH SAME AND TURN LEFT INTO SOUTH STREET, CONTINUE WITH THE SAME F BHEKUZULU TAXI RANK.	ROAD AND TU	RN LEFT INTO WEST STREET, CONTINUE WITH THE SAME ROAD

		<b>transport</b> Department: Transport Province of KwaZulu-Natal		GAZETTE LGKZNG39-2020-JAN REGION: ALL
1)	Application Nun	nber: APP0118903	2)	Gazette Number: LGKZNG39-2020-JAN
3)	Applicant: ZR M ID NO. 64122057 Association: UM		4)	Applicant Address: P O BOX 11390 UMZINTO UMZINTO KWA-ZULU NATAL 4200
5)	Existing Licence ID NO. NOT APP	Beneficial Holder: NOT APPLICABLE	6)	Existing Licence Holder Address: NOT APPLICABLE
7)	Type of applicat	ion: NEW OPERATING LICENCE	8)	Operating Licence Number: LKNKZN0129028
9)	Vehicle Type: M	INIBUS	10)	1 X 13 (SEATED) + 0 (STANDING)
11)	Region: UGU-O	GWINI		
12.1			D P 197, THEN PF	ROCEED TO UMZINTO TAXI RANK. OFFLOAD AND RETURN ALONG
12.2	2 2206LS2206LS00053228 - UMGAI TO DURBAN (WARWICK AVENUE) FROM UMGAI TAXI RANK INTO D492, JOIN ROAD P197, DROP OFF ONLY, INTO P223 ROAD THEN PROCEED TO SCOTTSBURGH TAXI RANK DROP OFF ONLY, PROCEED ALONG M4 TO WARWICK AVENUE IN DURBAN TAXI RANK. OFFLOAD AND RETURN ALONG FORWARD ROUTE IN REVERSE.			
12.3	2206LS2206LS00053229 - UMGAI TO HIGHFLATS UMGAI TAXI RANK INTO D492, JOIN ROAD P245, INTO R612, DROP OFF ONLY, INTO D49, DROP ONLY AND PROCEED TO HIGHFLATS TAXI RANK. OFFLOAD, LOAD AND RETURN ALONG FORWARD ROUTE IN REVERSE.			
12.4	2206LS22067A10053230 - UMGAI TO PORT SHEPSTONE UMGAI TAXI RANK INTO ROAD D492, JOIN D492, JOIN R102 DROP OFF ONLY, JOIN RYDEA THEN PROCEED TO PORT SHEPSTONE TAXI RANK. OFFLOAD AND RETURN ALONG FORWARD ROUTE IN REVERSE.			

		transport		GAZETTE	
27		Department:		LGKZNG39-2020-JAN	
-		Transport		REGION: ALL	
	ASSERTATE SALAR	Province of KwaZulu-Natal		REGION. ALL	
1)	Application Nur	nber: APP0119276	2)	Gazette Number: LGKZNG39-2020-JAN	
3)	Applicant: TQ S ID NO. 63032604 Association: BA		4)	Applicant Address: P.O BOX 20405 GAMALAKHE	
5)	Existing Licenc ID NO. 70051512	e Holder: KV MPISANE 211085	6)	4249 Existing Licence Holder Address: P.O BOX 1002 MARGATE 4275	
7)	Type of application	tion: NORMAL TRANSFER	8)	Operating Licence Number: LGKZN1003000156	
9)	Vehicle Type: N	IINIBUS	10)	1 X 13 (SEATED) + 0 (STANDING)	
11)	Region: UGU-O	GWINI			
12.1	2206FG220BGG	00194259 - PORT EDWARD TO WOZA / NZIMAKWE RC	DUTE.		
	TURN LEFT TOW	VARDS IZINGOLWENI. NZIMAKWE ROADTARR ROA	AD, PROCEED TO AND DROP OFF A	R61 TOLL TOWARDS MARGATE , PROCEED R61 PALM BEACH, ) MUNSTER ROAD ?MUNSTER SHOPPING CENTRE, TURN RIGHT IT GATE STORE, THONGASI ROAD D1097, TURN RIGHT D0861- VARD TAXI RANK.	
12.2	2206FG220BGG	00194260 - PORT EDWARD - XOLO/ GCILIMA ROUTE			
	ROAD, TURN RI ROAD, PROCEE DROP OFF AND	GHT PENDUKA TOWARDS GCILIMA AND MARGATE T D PASS JABULANI STORE D1095 GRAVEL XOLO SER	AXI RANK, PROC VICE GRAVEL R AROUND AT NK	S XOLO ROUTE TRIBAL AREA, PORT EDWARD/ IZINGOLWENI TARR EED WITH GRAVEL ROAD PENDUKA MANZAMHLOPHE GRAVEL DAD, PROCEED ALONG TOWARDS GCILIMA, KWA MKHIZE STORE ? OTHANENI/THUTHUKA TAXI RANK, TURN RIGHT OKHUSHWINI SAME BACK.	
12.3	2206FG22067A0	0194261 - PORT EDWARD TO PORT SHEPSTONE			
	FROM PORT EDWARD TAXI RANK TURN RIGHT TO THE ROBOT, AT THE ROBOT TURN LEFT TO R61 AND PROCEED WITH R61 TOWARDS MUNSTER PICK UP AND DROP OFF AT MUNSTER, PROCEED TO TRAFALGAR PICK UP AND DROP OFF AND PROCEED TOWARDS SAN LAMEER PICK UP AND DROP OFF MARINA BEACH PROCEED TOWARDS SOUTHBROOM BUS STOP PICK UP AND DROP. PROCEED STRAIGHT WITH R61, TURN LEFT TO ALFORD ROAD AND TURN RIGHT WITH ALFORD TO R620, PROCEED WITH R620 MARINE DRIVE TO MANABA PICK UP AND DROP OFF AT MANABA BUS STOP, PROCEED WITH MARINE DRIVE UVONGO PICK UP AND DROP OFF. UVONGO BUS STOP, PROCEED TO ST MICHAELS PICK UP AND DROP OFF AT ST MICHAELS, PROCEED TO SHELLY BEACH STOP AT ABRI SPIES PICK UP AND DROP OFF, PROCEED WITH MARINE DRIVE TOWARDS MC DONALDS FARM STOP AND DROP OFF PORT SHEPSTONE TECHNIKON PROCEED WITH R61TURN RIGHT AT QUARRY ROAD INTERSECTION TURN LEFT IN BAZLEY ROAD TURN LEFT INTO CORNNER ROAD TURN RIGHT IN MC ARTHUR STREET TURN RIGHT IN DENNIS SHEPSTONE TURN LEFT IN RYDER STREET ACROSS NELSON MANDELA INTO PORT SHEPSTONE TAXI RANK SAME ROUTE BACK TO PORT EDWARD.(CHANGE OF STARTING POINT) AS PER THE DECISION OF THE BOARD.				
12.4	2206EV2206EZ0	0194264 - MVUTSHINI TO MARGATE.			
	D1091 AT BANG RIGHT INTO FAS	UNI STORE PICK UP BANGUNI STORE, PROCEED TH	EN TURN LEFT II OFF RAMSGATE	NKUNTSHANE PICK UP AT MBHELE BUS STOP, TURN RIGHT TO NTO GRAVEL ROAD OATLANDS TOWARDS GAMALAKHE, TURN TURN LEFT WITH R620 TO MARGATE-PROCEED WITH MARINE	
12.5	2206EO2206EZ0	00194265 - 8.GCILIMA ROUTE TO MARGATE.			
	STOPPING ZON PROCEED ALON	E TURN RIGHT D203 BHOKODISA, STOP AT MHLABU	LUNGILE SCHOC	NI MBAMBI HIGH SCHOOL PICK UP AND DROP OFF, MQADI IL, THANDOKUHLE / SHAKA STORE DROP OFF AND PICK UP, MSGATE TURN OFF, TURN LEFT IN MARINE DRIVE, TURN RIGHT	
12.6	220BGY2206EZ0	00194266LAMONT ROUTE- MARGATE .			
	STOP PICK UP A	AND DROP OFF, MTHOMBOTHI SCHOOL STOPPING Z	ONE, PROCEED	IGH SCHOOL, PROCEED ALONG D1091 GRAVEL ROAD, DLAMINI ALONG TO LUDIMALA CLINIC PICK UP AND DROP OFF ZONE, OAD NGWEMABALA, TURN TOWARDS SUNDUZA TAXI RANK. USE	
12.7	220BGG2206EZ	00194262 - PORT EDWARD TO MARGATE.			
	FROM PORT EDWARD TAXI RANK TURN RIGHT TO THE ROBOT, AT THE ROBOT TURN LEFT TO R61 AND PROCEED WITH R61 TOWARDS MUNSTER PICK UP AND DROP OFF AT MUNSTER, PROCEED TO TRAFALGAR PICK UP AND DROP OFF AND PROCEED TOWARDS SAN LAMEER PICK UP AND DROP OFF MARINA BEACH PROCEED TOWARDS SOUTHBROOM BUS STOP PICK UP AND DROP OFF, PROCEED STRAIGHT WITH R61, TURN LEFT TO ALFORD ROAD AND TURN RIGHT WITH ALFORD TO R620, PROCEED WITH R620 TO EMOYENI TAXI RANK, SAME ROUTE BACK TO THE RANK.				
12.8	2206EO2206EZ0	00194263 - GCILIMA TO MARGATE GCILIMA TAXI RANI	K.		
	FROM GCILIMA R-D MARGATE, SERVICE TURN LEFT NKAMPINI-MBAMBI HIGH SCHOOL PICK UP DROP OFF MQADI STOPPING ZONE, TURN RIGHT D203- BHOKODISA, STOP AT MHLABULUNGILE SCHOOL, THANDOKUHLE STORE/SHAKA STORE DROP OFF AND PICK UP, PROCEED ALONG D203, TURN LEFT R61 TOWARDS MARGATE, TURN LEFT AT RAMSGATE TURN OFF, TURN RIGHT AT ALFORD AVENUE, TURN LEFT IN MARINE DRIVE, TURN INTO EMOYENI TAXI RANK, RETURN SAME BACK TO GCILIMA.				
12.9	220BGG2206FG	00194258 - PORT EDWARD / BRAEMAR/IZINGOLWENI	/ MARGATE ROU	TE	
	IZINGOLWENI, T ROAD – ENKON PROCEED TO B	URN RIGHT- GRAVEL ROAD BREAMER /NZIMAKWE F ENI TOWARDS NZIMAKWE, PROCEED ALONG, PASS	ROAD, ENKONEN ENTABENI SCHO PORT EDWARD, F	O BREAMER ROAD. PROCEED ALONG BREAMER ROAD TOWARDS II STORE- DROP OFF AND PICK UP, PROCEED ALONG GRAVEL DOL, PROCEED SOMPISI STORE, TURN LEFT D861 TO WOZA, PROCEED PASS THONGASI SCHOOL, THONGASI TAXI RANK, BACK.	

		<b>transport</b> Department: Transport Province of KwaZulu-Natal		GAZETTE LGKZNG39-2020-JAN REGION: ALL
1)	Application Num	iber: APP0119572	2)	Gazette Number: LGKZNG39-2020-JAN
3)	Applicant: MS M ID NO. 46101852 Association: DU		4)	Applicant Address: 105 HIGHLANDS ROAD DURBAN NORTH KWA-ZULU NATAL 4051
5)	Existing Licence ID NO. NOT APP	Holder: NOT APPLICABLE LICABLE	6)	Existing Licence Holder Address: NOT APPLICABLE
7)	Type of applicat	ion: NEW OPERATING LICENCE	8)	Operating Licence Number: LKNKZN0127838
9)	Vehicle Type: MI	DIBUS	10)	1 X 22 (SEATED) + 0 (STANDING)
11)	Region: GREATE	ER NORTH		
12.1	FROM TAXI RANI STREET BECOM		INTO R102, RIGHT	) ALICE STREET BECOMING OLD FORT ROAD, LEFT INTO STANGER INTO MARKET LANE INTO TONGAAT TAXI RANK AND RETURN TO IAN.
12.2	21004R2206U200049656 - DURBAN TO VERULAM FROM RANK 62 IN PRINCE EDWARD STREET, ALONG PRINCE EDWARD STREET, LEFT INTO FIELD STREET, RIGHT INTO OLD FORT ROAD, LEFT INTO M4, LEFT OFF RAMP ON M41 PROCEED TO R102, RIGHT INTO WICK STREET, LEFT INTO IRELAND STREET TAXI RANK AND RETURN ALONG THE SAME ROUTE AS PER C BELOW. ALTERNATIVE SAME ROUTE AS SET OUT IN 3A, ALONG M4, LEFT ON M27 / UMDLOTI LINK ROAD, PROCEED TO IRELAND STREET TAXI RANK AND RETURN ALONG THE SAME ROUTE IN REVERSE. FROM TAXI RANK IN IRELAND STREET, ALONG IRELAND STREET, RIGHT INTO WICK STREET, LEFT INTO R102 BECOMING M41, RIGHT INTO M4			
40.0	STANGER STREE PRINCE EDWARI	ET, PRINCE ALFRED STREET RIGHT INTO ORDNA D STREET INTO TAXI RANK 62.	NCE ROAD, BECO	MING LEOPOLD STREET, LEFT INTO GREY STREET, RIGHT INTO
12.3	FROM DURBAN-	049661 - CHARTER SERVICE VERULAM TO POINTS WITHIN PROVINCE OF KZN OR SETTING DOWN OF PASSENGERS EN ROUTE		

		<b>transport</b> Department: Transport Province of KwaZulu-Natal		GAZETTE LGKZNG39-2020-JAN REGION: ALL		
	SAULE SAUL					
1) 3)	Applicant: ET D ID NO. 6501051		2) 4)	Gazette Number: LGKZNG39-2020-JAN Applicant Address: C172 KHABAZELA MPUMALANGA T/SHIP HAMMERSDALE KWA-ZULU NATAL 3699		
5)	Existing Licenc ID NO. NOT APP	e Holder: NOT APPLICABLE PLICABLE	6)	Existing Licence Holder Address: NOT APPLICABLE		
7)	Type of applica	tion: NEW OPERATING LICENCE	8)	Operating Licence Number: 254687		
9)	Vehicle Type: N	1INIBUS TAXI	10)	1 X 9-16 (SEATED) + 0 (STANDING)		
11)	Region: DURBA	N WEST				
12.1	MPUMALANGA	TAXI RANK TO EMALANGENI				
	SHEZI STREET, TO P385. PICK A	PICK UP PASSENGERS, RIGHT TO MEYIWA STREET, LEFT	TO SHEZ OP, RIGH	RS, RIGHT TO MEYIWA ROAD, PICK UP PASSENGERS, LEFT TO MAIN ROAD, PICK AND DROP PASSENGERS, RIGHT TO 74085IGHT T TO LUBEX ROAD, PICK AND DROP, RIGHT TO SIBISI ROAD, PICK AXI RANK(KWAMCOYI).		
12.2	MPUMALANGA	TAXI RANK TO HILLCREST				
	FROM MPUMALANGA TAXI RANK (KWAMCOYI), TO 3001 STREET, PICK AND DROP, PASSENGERS, RIGHT TO MEYIWA ROAD, PICK UP PASSENGERS, RIGHT TO MEYIWA ROAD, PICK AND DROP PASSENGERS, LEFT TO SHEZI STREET, PICK AND DROP PASSENGERS, RIGHT TO MEYIWA STREET, PICK AND DROP PASSENGERS, LEFT TO SHEZI STREET, PICK AND DROP PASSENGERS, RIGHT TO 74085 STREET, PICK AND DROP PASSENGERS, RIGHT TO P385, PICK UP PASSENGERS, JOIN N3 (NO PICKING UP OF PASSENGERS), LEFT TO M13, OFF-RAMP AND TURN LEFT KASSIER ROAD ROAD(M46), RIGHT TO OLD MAIN ROAD, DROP OFF PASSENGERS ON OLD MAIN ROAD, LEFT TO INANDA ROAD, DROP OFF PASSENGERS, TURN RIGHT TO HILLCREST TAXI RANK AND RETURN ON THE SAME ROUTE.					
12.3	MPUMALANGA	TAXI RANK TO MPUMALANGA MALL				
	SHEZI MAIN RO		UP PASS	ERS, RIGHT TO MEYIWA ROAD, PICK UP PASSENGERS, LEFT TO ENGERS, RIGHT TO KUNENE STREET, PICK UP PASSENGERS, IGA TAXI RANK (KWAMCOYI)		
12.4	MPUMALANGA	TAXI RANK TO MLABA VILLAGE				
	UP PASSENGER	RS, RIGHT TO 74095 STREET, PICK AND DROP PASSENGER	S, CROSS	ERS, RIGHT TO MEYIWA ROAD, PICK UP TO SHEZI STREET, PICK P385 HEADING MLABA VILLAGE MAIN ROAD, PICK AND DROP TAXI RANK ON THE SAME ROUTE TO MPUMALANGA TAXI RANK		
12.5	22065K22065K0	0052050 - CHARTER SERVICE.				
	FROM MPUMAL	ANGA TAXI RANK TO POINT WITHIN THE PROVINCE OF KZN	ONLY.N	O PICKING UP OR SETTING DOWN OF PASSENGERS EN ROUTE.		
12.6	22065K2206LS0	0052048 - MPUMALANGA TAXI RANK TO DURBAN.				
	PASS MARRIAN	HILL TOLL PLAZA, OR N3, LEFT M13, LEFT OLD MAIN ROAD ORTH, RIGHT INTO BEREA ROAD, INTO WEST STREET, LEF	PINETOV	, TURN RIGHT 74095 STREET, TURN RIGHT P385, TURN RIGHT N3, /N, RIGHT STAPLETON ROAD, LEFT M13, LEFT N3, TURN LEFT INTO ?USSELL STREET AND RANK AT THE INTERSECTION OF RUSSELL		
	ALTERNATIVE F	ROUTE.				
	TURN SMITH ST		RANK AS	GHT INTO GREY STREET, BECOMING BROAD STREET, RIGHT ABOVE, RETURN TRIP – FROM RANK AT THE INTERSECTION OF E ROUTE AS THE FORWARD TRIP.		
12.7	22065K2206R40	0052047 - MPUMALANGA TO WESTMEAD.				
	PASS MARIANH ROAD, LEFT SW MPUMALANGA	ILL TOLL PLAZA, LEFT RICHMOND ROAD, LEFT WESTMEAD /ANFIELD ROAD, LEFT INTO TAXI HOLDING ON COMMERCIA	ROAD, L	, TURN RIGHT 74095 STREET, TURN RIGHT P385, TURN RIGHT N3, EFT ALEXANDER ROAD, RIGHT TRAFFORD ROAD, LEFT RICHMOND AND RETURN BACK ON THE SAME ROUTE TO ALL UNITS WITHIN		
12.8	22065P22019O1	0052040 - MPUMALANGA TAXI RANK TO MATATIELE.				
	PIETERMARITZ	M MPUMALANGA TAXI RANK, TURN RIGHT TO MEYIWA ROA BURG, AND TURN OFF TO R56 UMLAAS ROAD. OND, IXOPO, UMZIMKHULU, KOSTAD TO OFFLOAD MATATIE				
12.9	OUTBOUND: FROM MATATIELE TAXI RANK, STATION ROAD, MARKET ROAD, 56 TO UMLAAS ROAD ROUTE: UMLAAS ROAD, CAMPERDOWN, CATO RIDGE GEORGEDALE TO MPUMALANGA TOWNSHIP AND EMALANGENI. 22065P22065F10052033 - MPUMALANGA – CAMPERDOWN.					
12.3	INBOUND: FROM	M MPUMALANGA.	RDOWN T	AXI RANK – ADJACENT TO CAMPERDOWN STATION (KPC 0021).		
	ROUTE: P385, N3, P418, CHURCH STREET, VR PLANK SQUARE TO CAMPERDOWN TAXI RANK – ADJACENT TO CAMPERDOWN STATION (KPC 0021). OUTBOUND: FROM CAMPERDOWN TAXI RANK – ADJACENT TO CAMPERDOWN STATION (KPC0021) ROUTE: VR PLANK SQUARE, SHEPSTONE, BISHOP, P418, N3, P385 TO MPUMALANGA.					

		transport	GAZETTE
- GR		Department:	LGKZNG39-2020-JAN
R	Manual SAUL	Transport <b>Province of KwaZulu-Natal</b>	REGION: ALL
12.10	22065P22065P00	052035 - MPUMALANGA TAXI RANK TO UM	LAAS ROAD.
	P385, TURN LEF		O MEYIWA MAIN ROAD, TURN LEFT 2011 STREET, TURN RIGHT 74095 STREET, TURN LEFT INATION UMLAAS ROAD.
	MEYIWA MAIN R	OAD.	A / INCHANGA / CATO RIDGE OFF-RAMP – JOIN R103, TURN RIGHT GEORGEDALE ROAD,
12.11		1052043 - MPUMALANGA TO HAMMERSDALL	
	FROM (ORIGIN): TURN KELY ROA	MPUMALANGA TAXI RANK ON MEYIWA MA	- IN ROAD, TURN LEFT 2011 STREET, TURN RIGHT 74095 STREET, TURN RIGHT P385, RIGHT II INDUSTRIES AND RETURN BACK ON THE SAME ROUTE TO ALL UNITS WITHIN
12.12	22065P22065Q00	0052034 - MPUMALANGA TAXI RANK TO CA	TO RIDGE AND ABBATOIR.
			URN LEFT 2011 STREET, TURN RIGHT 74095 STREET, TURN LEFT P385 BECOMING R103/P1- E ABBATTOIR TAXI RANK AND RETURN BACK ON THE SAME ROUTE.
12.13	22065P22068T10	052032 - MPUMALANGA - PIETERMARITZBU	IRG (VIA CHURCH STREET).
		I MPUMALANGA, P385, N3, N3/P338 (UMLAA KWANA (EAST), BOOM STREET TO BOOM /	S ROAD) INTERCHANGE, N3, MARKET ROAD INTERCHANGE, N3, BHAMBATHA (GREYTOWN), RETIEF TAXI TERMINAL (KPC0013).
		DM BOOM / TAXI TERMINAL (KPC0013), BOO HANGE, N3, P385.	DM STREET, MASUKWANA STREET (EAST), ECHO ROAD, ORTHMANN, N3, N3/P338 (UMLAAS
	ALTERNATIVE -	INBOUND	
			CAMPERDOWN TAXI RANK KPX0021, VR PLANK SQUARE, SHEPSTONE, BISHOP, P418, N3 / NTERCHANGE, N3, BHAMBATHA (GREYTOWN), CHURCH STREET, MASUKWANA (EAST),
	(B) P385, N3, P41 P338 (UMLAAS F		CAMPERDOWN TAXI RANK KPX 0021), VR PLANK SQUARE, SHEPSTONE, BISHOP, P418, N3 / NTERCHANGE, N3, ARMITAGE, CHATTERTON, BOSHOFF, BOOM STREET, RETIEF STREET,
	ALTERNATIVE -	OUTBOUND,	
		ET, MASUKWANA (EAST), ECHO, ORTHMAN STONE, BISHOP, P418, N3, P385.	N, N3, N3 / P338 (UMLAAS ROAD) INTERCHANGE, P418, CHURCH STREET, VR PLANK
		ROAD, OFF-RAMP TO MARKET ROAD, ON- LONG THIS SECTION OF THE ROUTE IS NO	RAMP, ONLY OFFLOADING OF PASSENGERS IS PERMITTED. THE LOADING OF T PERMITTED.
12.14	22065P2206RK00	0052046 - MPUMALANGA TAXI RANK TO PIN	ETOWN.
	N3, LEFT M13, P.	ASS EVERTON, MAYTIME STORES, KLOOF,	D, TURN LEFT 2011 STREET, TURN RIGHT 74095 STREET, TURN RIGHT P385, TURN RIGHT LEFT TURN OLD MAIN ROAD, RIGHT ANDERSON ROAD, LEFT TURN STANFIELD LANE, N THE SAME ROUTE TO ALL UNITS WITHIN MPUMALANGA.

		<b>transport</b> Department: Transport <b>Province of KwaZulu-Natal</b>		GAZETTE LGKZNG39-2020-JAN REGION: ALL		
1)	Application Nur	nber: APP0119866	2)	Gazette Number: LGKZNG39-2020-JAN		
3)	Applicant: SV K ID NO. 74122510 Association: BF	WEYAMA 041083 IEKITHEMBA TAXI ASSOCIATION <b>e Holder:</b> NOT APPLICABLE	4) 6)	Applicant Address: Y167 PHILANI VALLEY UMLAZI 4031 Existing Licence Holder Address:		
	ID NO. NOT APP	LICABLE		NOT APPLICABLE		
7)	Type of application	tion: NEW OPERATING LICENCE	8)	Operating Licence Number: NOTAVAILABLE		
9)	Vehicle Type: N	IINIBUS	10)	1 X 15 (SEATED) + 0 (STANDING)		
11)	Region: NINGIZ	MU 2				
12.1	2202IR2202IR00	049177 - CONDITIONS - BHEKITHEMBA TAXI ASSO	CIATION			
	1.PASSENGERS	MAY BE PICKED UP AND / OR SET DOWN ONLY A	T DESIGNATED TA	XI RANKS OR TAXI STOPS, WHICH WILL EXCLUDE BUS STOPS.		
	MUST BE SUPP	LIED TO THE BOARD				
	ACT 22 OF 2000	THE PICKING UP AND SETTING DOWN DOWN OF JST BE SUPPLIED TO THE BOARD	PASSENGERS ON	A COMMON ROUTE, AS CONTEMPLATED IN SECTION 88(2)(B) OF SUCH ROUTE IS NOT PERMITTED, A COPY OF SUCH AN		
12.2	<ul> <li>4. AT RANKS, WHETHER ON STREET OR OFF-STREET, ONLY THE TAXIS THAT CAN BE ACCOMMODATED IN THE DEMARCATED AREA MAY OCCUPY THE RANK, EXCESS VEHICLES MUST HOLD ELSEWHERE AT DESIGNATED HOLDING AREAS</li> <li>5. RANK PERMITS OR LETTERS OF AUTHORITY MUST BE PRODUCED IN RESPECT OF ALL RANKS IN MUNICIPALITY ARREARS, IN PARTICULAR MAJOR TOWN AND CITIES.</li> <li>6. THE ALLOCATION OF ANY ROUTE OR PORTION OF A ROUTE IS SUBJECT TO THE CONDITION THAT IT HAS BEEN APPROVED AND ALLOCATED IN GOOD FAITH AND THAT SUCH ROUTE WILL BE INVALID SHOULD IT TRANSPIRE THAT THE ROUTE PORTION THEREOF WILL, OR HAS CAUSED CONFLICT DUE TO IT HAVING BEEN APPROVED BASED ON INCORRECT OR FALSE INFORMATION SUPPLIED TO THE BOARD OR AS RESULT OF AN ERROR. IN SUCH INSTANCE THE OPERATING LICENSE MUST BE RETURNED TO THE BOARD FOR CORRECTION.</li> <li>7. THE VEHICLE MUST BE COVERED BY MOTOR VEHICLE INSURANCE AS WELL AS PERSONAL LIABILITY INSURANCE.</li> </ul>					
	FROM CC SECT ALONG UMBUM IN REVERSE.	BULU ROAD (M 35) AND PROCEED TO ISIPINGO OF	INTO 2104, LEFT IN R PROSPECTON A	NTO 2103 AND PROCEED TO M.R. 60 AND TURN LEFT INTO AND S PER ROUTES 6.1 OR 6.2 AND RETURN ALONG THE SAME ROUTE		
12.3	FROM AA SECT LEFT INTO BOY		TO BHUBESI LANE	E, RIGHT INTO DINGANE AVENUE, RIGHT INTO NGWENYA GROOVE, D SIMELANE DRIVE. ENTER SOUTH SPINAL ROAD, LEFT INTO 2104, D AS PER ROUTE NO 1.		
12.4	TO PROSPECTO PROSPECTON F		JRN RIGHT INTO P	EFFELS ROAD, INTO JOINER ROAD AND PROCEED INTO ROSPECTON ROAD AND PROCEED, LEFT INTO WILCOX ROAD, IZI AS PER THE FORWARD ROUTE IN REVERSE.		
12.5	FROM ABOVE S ROAD CONTINU OF MOORE ROA	E TO WILCOX ROAD TURN RIGHT OF PROSPECTION	ON ROAD TURN LE THE RANK AT CITY	ND M.R 60 TURN LEFT PF OLD MAIN ROAD ENTERED TO JEFFELS FT OF N2 CONTINUE TO M4 (INKOSI ALBERT LUTHULI), GOES LEFT MARKET ENTER WITH RIGHT OF WEST STREET ALIGHT ONLY, FR TO QUEEN STREET AT THE RANK (RANK 104).		
	TO QUEEN STREET TAXI RANK, RIGHT OF ALBERT STREET, LEFT OF LEOPOLD STREET, LEFT OF MARKET ROAD INTO WILLIAMS/ SYDNEY ROAD, UMBILO ROAD / SARMA ROAD, EDWIN SWALES, RIGHT OF SOUTH COAST ROAD, LEFT OF HIMALAYAS ROARD, RIGHT OF M14 INTO N2 CONTINUE WITH THE ABOVE ROUTE WHICH GOES TO UMLAZI. IN M4 (INKOSI ALBERT LUTHULI) TURN RIGHT OF WEST STREET, TURN LEFT OF RUSSELS STREET, TURN RIGHT TO VICTORIA STREET, AND TURN RIGHT WITHQUEEN STRET AND GO TO RANK AT QUEEN STREET OR GOES TO QUEEN STREET AND TURN LEFT OF GREY STREET AND TURN RIGHT OF PINE STREET, WE TURN TO LEFT CONTINUE WITH DEVIS LANE IN THE RANK.					
	FROM QUEEN STREET TAXI RANK TURN LEFT OF GREY STREET CONTINUE TO BROAD STREET TURN RIGHT OF SMITH STREET CONTINUED TO M14, AND CONTINUED TO N2 AND TURN LEFT TO PROSPECTION OFF RAMP ENTER WITH RIGHT OF PROSPECTON ROAD, CONTINUE WITH LEFT OF WILCOX ROAD, AND JOIN JEFFELS ROAD ENTER TO OLD MAIN ROAD,					
40.5	SAVILLE STREE	T TURN RIGHT OF BROAD STREET AND WE RETU		ART AT DEVIS LANE TAXI RANK WE TURN LEFT AND GOES TO ENTIONED ABOVE.		
12.6	FROM M 35, LEF	00049171 - UMLAZI SECTIONAA TO ISIPINGO T INTO OLD MAIN ROAD, LEFT INTO ALEXANDRA / LONG THE SAME ROUTE IN REVERSE.	AVENUE, RIGHT IN	TO THOMAS AVENUE AND PROCEED TO ISIPINGO TAXI RANK C		

		transport Department: Transport Province of KwaZulu-Nat	al	GAZETTE LGKZNG39-2020-JAN REGION: ALL
12.7	238V1A2001AE0	0049175 - CONDITIONS		
	1. PASSENGERS	MAY BE PICKED UP AND/OR SET DO	OWN ONLY AT DESIGNATED TAXI RANKS OR TAXI S	TOPS, WHICH WILL EXCLUDE BUS STOPS.
		NKING ON PRIVATE PROPERTY IS N IED TO THE BOARD.	OT PERMITTED WITHOUT THE WRITTEN PERMISSIO	ON OF THE LANDLORD, A COPY OF WHICH
	ACT 22 OF 2000,	/ING ENTERED INTO AN AGREEMEN THE PICKING UP AND SETTING DOV IED TO THE BOARD.	T WITH OTHER OPERATORS ON A COMMON ROUTE VN OF PASSENGERS ON SUCH ROUTE IS NOT PERI	E, AS CONTEMPLATED IN SECTION 88(2)(B) OF MITTED. A COPY OF SUCH AN AGREEMENT
		HETHER ON STREET OR OFF STREE VEHICLES MUST HOLD ELSEWHERE	T, ONLY THE TAXIS THAT CAN BE ACCOMODATED I AT DESIGNATED HOLDING AREAS.	IN THE DEMARCATED AREA MAY OCCUPY THE
		S OR LETTERS OF AUTHORITY MUS IES AND IN PARTICULAR INTER-PRO	T BE PRODUCED IN RESPECT OF ALL RANKS IN MU IVINCIAL DESTINATIONS.	JNICIPAL AREAS, IN PARTICULAR MAJOR
	GOOD FAITH AN CONFLICT DUE ERROR. IN SUCH	D THAT SUCH ROUTE WILL BE INVA TO IT HAVING BEEN APPROVED BAS HINSTANCE THE OPERATING LICEN	F A ROUTE IS SUBJECT TO THE CONDITION THAT IT LID SHOULD IT TRANSPIRE THAT THE ROUTE OR P ED ON INCORRECT OR FALSE INFORMATION SUPP CE MUST BE RETURNED TO THE BOARD FOR CORF IICLE INSURANCE AS WELL AS PERSONAL LIABILIT	ORTION THEREOF WILL, OR HAS CAUSED LIED TO THE BOARD OR AS A RESULT OF AN RECTION.
12.8	-	0049176 - M35 TO PROSPECTON ROA		TINOUNANCE
		RETURN AND TURN RIGHT INTO PRO	JEFFELS ROAD, INTO JOINER ROAD AND PROCEEI DSPECTON ROAD AND PROCEED, INTO OLD MAIN R	

		<b>transport</b> Department: Transport Province of KwaZulu-Natal		GAZETTE LGKZNG39-2020-JAN REGION: ALL
1)	Application Nun	nber: APP0119894	2)	Gazette Number: LGKZNG39-2020-JAN
3)	Applicant:  LIF ID NO. 2019/174 Association: NC		4)	Applicant Address: P O BOX 1046 ESIKHAWINI 3887
5)	Existing Licence ID NO. NOT APP	e Holder: NOT APPLICABLE PLICABLE	6)	Existing Licence Holder Address: NOT APPLICABLE
7)	Type of applicat	ion: NEW OPERATING LICENCE	8)	Operating Licence Number: NOTAVAILABLE
9)	Vehicle Type: O	THER	10)	1 X 68 (SEATED) + 21 (STANDING)
11)	Region: UTHUN	GULU		
12.1	KZPRERC281329 AND RETURN.	98 - FROM 22 CERAMIC CURVE ALTON RICHARDS	BAY TO VARIOUS	DESTINATION POINTS WITHIN THE PROVINCE OF KWAZULU NATAL

		<b>transport</b> Department: Transport Province of KwaZulu-Natal		GAZETTE LGKZNG39-2020-JAN REGION: ALL
1)	Application Num	nber: APP0119899	2)	Gazette Number: LGKZNG39-2020-JAN
3)	Applicant:  LIF ID NO. 2019/174 Association: NC		4)	Applicant Address: P O BOX 1046 ESIKHAWINI 3887
5)	Existing Licence ID NO. NOT APP	• Holder: NOT APPLICABLE LICABLE	6)	Existing Licence Holder Address: NOT APPLICABLE
7)	Type of applicat	ion: NEW OPERATING LICENCE	8)	Operating Licence Number: NOTAVAILABLE
9)	Vehicle Type: O	THER	10)	1 X 22 (SEATED) + 0 (STANDING)
11)	Region: UTHUN	GULU		
12.1	KZPRERC281329 AND RETURN.	8 - FROM 22 CERAMIC CURVE ALTON RICHARDS	BAY TO VARIOUS	DESTINATION POINTS WITHIN THE PROVINCE OF KWAZULU NATAL

		<b>transport</b> Department: Transport Province of KwaZulu-Natal		<b>GAZETTE</b> LGKZNG39-2020-JAN REGION: ALL
1)	Application Nun	nber: APP0119901	2)	Gazette Number: LGKZNG39-2020-JAN
3)	Applicant:  LIF ID NO. 2019/174 Association: NC		4)	Applicant Address: P O BOX 1046 ESIKHAWINI 3887
5)	Existing Licence ID NO. NOT APP	e Holder: NOT APPLICABLE PLICABLE	6)	Existing Licence Holder Address: NOT APPLICABLE
7)	Type of applicat	ion: NEW OPERATING LICENCE	8)	Operating Licence Number: NOTAVAILABLE
9)	Vehicle Type: O	THER	10)	1 X 36 (SEATED) + 0 (STANDING)
11)	Region: UTHUN	GULU		
12.1	KZPRERC2813298 - FROM 22 CERAMIC CURVE ALTON RICHARDS BAY TO VARIOUS DESTINATION POINTS WITHIN THE PROVINCE OF KWAZULU NATAL AND RETURN.			

		<b>transport</b> Department: Transport Province of KwaZulu-Natal		GAZETTE LGKZNG39-2020-JAN REGION: ALL
1)	Application Nun	nber: APP0119902	2)	Gazette Number: LGKZNG39-2020-JAN
3)	Applicant:  LIF ID NO. 2019/174 Association: NC		4)	Applicant Address: P O BOX 1046 ESIKHAWINI 3887
5)	Existing Licence ID NO. NOT APP	• Holder: NOT APPLICABLE LICABLE	6)	Existing Licence Holder Address: NOT APPLICABLE
7)	Type of applicat	ion: NEW OPERATING LICENCE	8)	Operating Licence Number: NOTAVAILABLE
9)	Vehicle Type: O	THER	10)	1 X 63 (SEATED) + 12 (STANDING)
11)	Region: UTHUN	GULU		
12.1	KZPRERC281329 AND RETURN.	8 - FROM 22 CERAMIC CURVE ALTON RICHARDS	BAY TO VARIOUS	DESTINATION POINTS WITHIN THE PROVINCE OF KWAZULU NATAL

		<b>transport</b> Department: Transport Province of KwaZulu-Natal		GAZETTE LGKZNG39-2020-JAN REGION: ALL
1)	Application Nun	nber: APP0119904	2)	Gazette Number: LGKZNG39-2020-JAN
3)	Applicant:  LIF ID NO. 2019/174 Association: NC		4)	Applicant Address: P O BOX 1046 ESIKHAWINI 3887
5)	Existing Licence ID NO. NOT APP	Holder: NOT APPLICABLE LICABLE	6)	Existing Licence Holder Address: NOT APPLICABLE
7)	Type of applicat	ion: NEW OPERATING LICENCE	8)	Operating Licence Number: NOTAVAILABLE
9)	Vehicle Type: O	THER	10)	1 X 64 (SEATED) + 16 (STANDING)
11)	Region: UTHUN	GULU		
12.1	KZPRERC281329 AND RETURN.	98 - FROM 22 CERAMIC CURVE ALTON RICHARDS	BAY TO VARIOUS	DESTINATION POINTS WITHIN THE PROVINCE OF KWAZULU NATAL

		<b>transport</b> Department: Transport Province of KwaZulu-Natal		GAZETTE LGKZNG39-2020-JAN REGION: ALL
1)	Application Num	nber: APP0119906	2)	Gazette Number: LGKZNG39-2020-JAN
3)	Applicant:  LIF ID NO. 2019/174 Association: NC		4)	Applicant Address: P O BOX 1046 ESIKHAWINI 3887
5)	Existing Licence ID NO. NOT APP	Holder: NOT APPLICABLE LICABLE	6)	Existing Licence Holder Address: NOT APPLICABLE
7)	Type of applicat	ion: NEW OPERATING LICENCE	8)	Operating Licence Number: NOTAVAILABLE
9)	Vehicle Type: O	THER	10)	1 X 65 (SEATED) + 17 (STANDING)
11)	Region: UTHUN	GULU		
12.1	KZPRERC281329 AND RETURN.	8 - FROM 22 CERAMIC CURVE ALTON RICHARDS	BAY TO VARIOUS	DESTINATION POINTS WITHIN THE PROVINCE OF KWAZULU NATAL

		<b>transport</b> Department: Transport Province of KwaZulu-Natal		GAZETTE LGKZNG39-2020-JAN REGION: ALL
1)	Application Nun	nber: APP0119907	2)	Gazette Number: LGKZNG39-2020-JAN
3)	Applicant:  LIF ID NO. 2019/174 Association: NC		4)	Applicant Address: P O BOX 1046 ESIKHAWINI 3887
5)	Existing Licence ID NO. NOT APF	e Holder: NOT APPLICABLE LICABLE	6)	Existing Licence Holder Address: NOT APPLICABLE
7)	Type of applicat	ion: NEW OPERATING LICENCE	8)	Operating Licence Number: NOTAVAILABLE
9)	Vehicle Type: O	THER	10)	1 X 22 (SEATED) + 0 (STANDING)
11)	Region: UTHUN	GULU		
12.1	KZPRERC281329 AND RETURN.	98 - FROM 22 CERAMIC CURVE ALTON RICHARDS	BAY TO VARIOUS	DESTINATION POINTS WITHIN THE PROVINCE OF KWAZULU NATAL

		<b>transport</b> Department: Transport Province of KwaZulu-Natal		GAZETTE LGKZNG39-2020-JAN REGION: ALL
1)	Application Nun	nber: APP0119910	2)	Gazette Number: LGKZNG39-2020-JAN
3)	Applicant:  LIF ID NO. 2019/174 Association: NC		4)	Applicant Address: P O BOX 1046 ESIKHAWINI 3887
5)	Existing Licence ID NO. NOT APP	• Holder: NOT APPLICABLE LICABLE	6)	Existing Licence Holder Address: NOT APPLICABLE
7)	Type of applicat	ion: NEW OPERATING LICENCE	8)	Operating Licence Number: NOTAVAILABLE
9)	Vehicle Type: O	THER	10)	1 X 65 (SEATED) + 16 (STANDING)
11)	Region: UTHUN	GULU		
12.1	KZPRERC281329 AND RETURN.	8 - FROM 22 CERAMIC CURVE ALTON RICHARDS	BAY TO VARIOUS	DESTINATION POINTS WITHIN THE PROVINCE OF KWAZULU NATAL

		<b>transport</b> Department: Transport Province of KwaZulu-Natal		GAZETTE LGKZNG39-2020-JAN REGION: ALL
1)	Application Nun	nber: APP0119911	2)	Gazette Number: LGKZNG39-2020-JAN
3)	Applicant:  LIF ID NO. 2019/174 Association: NC		4)	Applicant Address: P O BOX 1046 ESIKHAWINI 3887
5)	Existing Licence ID NO. NOT APP	Benoten Holder: NOT APPLICABLE	6)	Existing Licence Holder Address: NOT APPLICABLE
7)	Type of applicat	ion: NEW OPERATING LICENCE	8)	Operating Licence Number: NOTAVAILABLE
9)	Vehicle Type: O	THER	10)	1 X 64 (SEATED) + 14 (STANDING)
11)	Region: UTHUN	GULU		
12.1	KZPRERC281329 AND RETURN.	98 - FROM 22 CERAMIC CURVE ALTON RICHARDS	BAY TO VARIOUS	DESTINATION POINTS WITHIN THE PROVINCE OF KWAZULU NATAL

		<b>transport</b> Department: Transport Province of KwaZulu-Natal		GAZETTE LGKZNG39-2020-JAN REGION: ALL
1)	Application Num	nber: APP0119939	2)	Gazette Number: LGKZNG39-2020-JAN
3)	Applicant: TANS ID NO. 2001/0119 Association: NC		4)	Applicant Address: PRIVATE BAG X 6628 NEWCASTLE 2940
5)	Existing Licence ID NO. NOT APP	Holder: NOT APPLICABLE LICABLE	6)	Existing Licence Holder Address: NOT APPLICABLE
7)	Type of applicat	ion: NEW OPERATING LICENCE	8)	Operating Licence Number: NOTAVAILABLE
9)	Vehicle Type: Bl	SL	10)	1 X 36+ (SEATED) + 0 (STANDING)
11)	Region: UTHUK	ELA		
12.1		2 - FROM NO.05 GUTENBERG ROAD, NEWCASTL H POINT TO POINTS WITHIN THE REPUBLIC OF SO		ED PICK UP POINTS WITHIN THE PROVINCE OF KWAZULU/NATAL RETURN.

		<b>transport</b> Department: Transport Province of KwaZulu-Natal		GAZETTE LGKZNG39-2020-JAN REGION: ALL
1)	Application Nun	nber: APP0119940	2)	Gazette Number: LGKZNG39-2020-JAN
3)	Applicant: TANS ID NO. 2001/011 Association: NC		4)	Applicant Address: PRIVATE BAG X 6628 NEWCASTLE 2940
5)	Existing Licence ID NO. NOT APP	e Holder: NOT APPLICABLE LICABLE	6)	Existing Licence Holder Address: NOT APPLICABLE
7)	Type of applicat	ion: NEW OPERATING LICENCE	8)	Operating Licence Number: NOTAVAILABLE
9)	Vehicle Type: B	US	10)	1 X 36+ (SEATED) + 0 (STANDING)
11)	Region: UTHUK	ELA		
12.1	KZPRERC2794482 - FROM NO.05 GUTENBERG ROAD, NEWCASTLE TO PRE-ARRANGED PICK UP POINTS WITHIN THE PROVINCE OF KWAZULU/NATAL AND FROM SUCH POINT TO POINTS WITHIN THE REPUBLIC OF SOUTH AFRICA AND RETURN.			

×.	× 100			
		transport		GAZETTE
Sh		Department: Transport		LGKZNG39-2020-JAN
~	AND	Province of KwaZulu-Natal		REGION: ALL
1)	Application Num	nber: APP0120061	2)	Gazette Number: LGKZNG39-2020-JAN
	Applicant: LM N ID NO. 75021553 Association: NE ASSOCIATION		4)	Applicant Address: PO BOX3173 MANDENI 4490
	Existing Licence ID NO. NOT APP	Holder: NOT APPLICABLE LICABLE	6)	Existing Licence Holder Address: NOT APPLICABLE
7)	Type of applicat	ion: NEW OPERATING LICENCE	8)	Operating Licence Number: 1275801
.,	Vehicle Type: M		10)	1 X 13 (SEATED) + 0 (STANDING)
,	Region: ILEMBE			
12.1	2206WA2206WA0	00053268 - MANDINI RECKENS TO NEMBE DENDETHU VIA GO	CALEKA	, MACHIBINI
	FROM TAXI RAN	K IN MANDENI (RENCKENS SPAR) TO TAXI RANK IN NEMBE I	DENDET	THU VIA GCALEKA, MACHIBINI DIRECT AND RETURN
	FROM RENCKENS SPAR RANK, PROCEED TO THOKOZA ROAD AND DROP PASSENGERS AT NXELE STORE, PROCEED AND TURN LEFT ONTO NKONJANE ROAD AND RIGHT ON MSOMUHLE ROAD DROP-OFF PASSENGERS AT GCALEKA STORES, TURN LEFT ON NEMBE ROAD, DROP-OFF PASSENGERS AT GIGI CENTER, MSUTHINJA, BIYELA, MDANDA SGODINI, PASSAGE, LIBRAY, PORT NATAL 1, UDUMO , NKANTOLO, MACHIBINI, PORT –NATAL 2, MANTUNGWINI, NOYAKA, MAROMENI, MANQELE, JIKENI, CORNER HOUSE AND EDIPHINI, TURN LEFT TO DENDETHU VIA GRAVEL ROAD AN DROP-OFF PASSENGERS AT NEMBE SCHOOL, BAMBAPHANSI, MPEMANE, MZIMELA, MPOMPINI, MNGOMA, MAGWAZA, CELE, MANQAMU, NXUMALO, MKHIZE, DENDETHU SCOOL AND DENDETHU STORE DIRECT AND RETURN			
12.2	2206WA2206WA	00053269 - MANDINI RENCKENS - THEMBENI		
	ABOUT 2KM TO		SSENG	KONJANE ROAD AND FOLLOW THE SAME AS ON ROUTE 1 ABOVE, ERS AT POSINI, MBOKAZI, EZIHLABATHINI, MAPHATHA STORE ₨
12.3	FROM THE TAXI NOYAKA, MANTU KWA-GCALEKA, STORE, AND MK	JGWINI, NKANTOLO, UDUMO, PORT NATAL, BIYELA AND TUF TURN LEFT ONTO NKONJANE ROAD AND LEFT TO P459, AL1	RN RIGH ERNAT RN RIG	T CORNER HOUSE, NEMBE STORE, JIKENI, MANQELE MAROMENI, IT TO MSOMUHLE ROAD DROP-OFF AND PICK-UP PASSENGERS AT IVELV PICK UP AND DROP-OFF PASSENGERS AT DENDETHU HT ONTO NEMBE ROAD AND FOLLOW THE SAME AS ABOVE AND TURN
12.4	FROM THEMBEN NSIMBINI, TSHEI AND FOLLOW TH AT NSIMBINI, NG	NI, SINETHEMBA, MAPHATHA STORE, EZIHLABATHINI, MBOK IE SAME AS ON ROUTE NO.3, DROP-OFF PASSENGERS AT I	AZI AND	AD PICKING UP AND DROPPING PASSENGERS AT NGUBANDE, ) EPOSINI, TURN LEFT INTO NEMBE ROAD AND KWA-MANQELE E DIRECT AND RETURN, ALTERNATIVELY, PICK UP PASSENGERS T TO NDULINDE GRAVEL ROAD AND RIGHT ON MAIN ROAD P459
12.5	FROM MACAMBI ROAD, PICK AND	00053272 - MACAMBINI TO MANDENI (RENCKENS) NI RANK ENTER ROAD P709, PICK AND DROP PASSENGERS ) DROP PASSENGERS AT ZAMOKUHLE STORE AND ESILENC T TOTAL GARAGE, TURN RIGHT AT SAPPI ROBOTS ONTO R(	GENI, TU	
12.6	FROM APPROVE PICK-UP PASSEI HEZEKIYA, EMN PASSENGERS A PASSENGERS A GRAVEL ROAD,	NGERS, RETURN TO MAIN ROAD P710, PICKDROP-OFF AND GWENYA, NKULISA, AND KHANGELANI STORE, TURN LEFT V T KWA-SIBIYA, SHAYAMOYA AND GOBAMAHLAMVU AND RE' T NGUDWINI STORE, ENDUNENI, KWA-MASONDO, MSHIBE, H DROP-OFF AND PICK-UP PASSENGERS AT KHUZWAYO STO	PICK-UF 'IA GRA' FURN T( HLUNGV RE AND	
12.7	FROM APPROVE	00053275 - MACAMBINI TO ISITHEBE VIA NYONI ED TAXI RANK PROCEED ON P709, DROP-OFF AND PICK-UP I 2-OFF ONLY AT NYONI VIA P459 ROAD, DROP-OFF AND PICK		IGERS AT THENGELA STORE, LAMBOTHI, KWAJALI STORE AND SSENGERS AT ISITHEBE DIRECT AND RETURN
		D, JOIN R102 ROAD, DROP-OFF AND PICK-UP PASSENGERS PICK AND DROP PASSENGERS AT ISITHEBE DIRCT AND RE		QOFELA, SLENGENI, TUGELA BEACH AND TOTAL GARAGE VIA M415
12.8	KZNMT1221 - FR THEREFROM AN		T OF VF	RYHEID TO POINTS WITHIN A RADIUS OF 50 (FIFTY) KILOMETERS
	CHARTER SERV CHARTER SERV	ICE: ICE WITHIN THE PROVINCE OF KWAZULU-NATAL AND RETU	RN.	

1		transport		GAZETTE
2		Department:		
-		Transport		
	AND STRATE SALES	Province of KwaZulu-Natal		REGION: ALL
1)	Application Nur	nber: APP0120249	2)	Gazette Number: LGKZNG39-2020-JAN
3)	Applicant: S MA ID NO. 7811065		4)	Applicant Address: PO BOX 1851
		ONGOMA TAXI ASSOCIATION		NONGOMA 3950
5)	Existing Licenc ID NO. NOT APP	e Holder: NOT APPLICABLE PLICABLE	6)	Existing Licence Holder Address: NOT APPLICABLE
7)	Type of applica	tion: NEW OPERATING LICENCE	8)	Operating Licence Number: LGKZN0803000750
9)	Vehicle Type: N	IINIBUS	10)	1 X 15 (SEATED) + 0 (STANDING)
11)	Region: ZULUL/	AND		
12.1	22076I21004R10	050355 - NONGOMA TO DURBAN		
	FROM AN APPROVED NONGOMA TAXI RANK, TURN RIGHT TO NONGOMA MAIN ROAD INTO R66, PROCEED ALONG R66 AND PASS ULUNDI AND MELMOTH (NO DROP OR PICK UP WILL BE MADE). PROCEED INTO R34 AND PASS NDUNDULU AND TURN RIGHT INTO R66 AND PASS ESHOWE. FROM ESHOWE TOWN TURN LEFT TO TOTAL GARAGE (WHICH IS REFRESHMENT AREA. NO DROP OR PICK UP WILL BE MADE). PROCEED ALONG R66 AND PASS GINGINDLOVU (NO DROP OR PICK UP WILL BE MADE), AND PROCEED TO DOKODWENI N2 ON-RAMP TURN RIGHT AND JOIN N2 TOLL ROAD, PASS THROUGH UMVOTI PLAZA AND PASS BALLITO AND TURN INTO RIGHT INTO MAY BE MADE, NO PICKUPS), AND PROCEED ALONG R4 TO DURBAN INTO ORDINANCE ROAD, TURN LEFT INTO SOLDIERS WAY (DROP OFF AT THE KINGS GATE), TURN RIGHT INTO LEOPOLD ROAD REACHING WARWICK AVENUE, TURN RIGHT AND (DROP CAN BE MADE AT MARKET, NO PICK-UPS. PROCEED TO ALBERT ROAD AND TURN RIGHT TO UMNOENI ROAD, AND EXIT LEFT TO OSBORNE STREET AT THE APPROVED TAXI RANK. OFF LOAD, LOAD AND RETURN ALONG THE FORWARD ROUTE IN REVERSE.			
	UMVOTI PLAZA	ED TAXI RANK IN NONGOMA FOLLOW ROUTE AS PER	GENI ROAD, TUF	P TO BALLITO, PROCEED ALONG N2 TOLL ROAD THROUGH IN LEFT AND DROP OFF AT THE DURBAN STATION, PROCEED TO ED ABOVE.
	ENGEN GARAG	ED TAXI RANK IN NONGOMA, PROCEED TO N2 TOLL E, CROSS OVER TO WARWICK AVENUE, INTO ALICE RNE STREET AND RETURN ALONG ROUTE NUMBER	ROAD (DROP W	LEFT INTO N3. PROCEED ALONG N3, EXIT TO M13. DROP-OFF AT ILL BE MADE AT GREY STREET), PROCEED TO AN APPROVED
12.2		0050359 - NONGOMA TO NEWCASTLE		
	TO R33 ALONG CAN BE MADE C	VRYHEID. PROCEED ALONG R33 AND BLOOD RIVIER	R T-JUNCTION T	OME (DROP ONLY), AND TURN LEFT INTO R69, AND CROSS OVER URN RIGHT INTO R34 PROCEED ALONG R34 TO UTRECHT (DROP NO DROP ONLY) AND PROCEED TO NEWCASTLE, INTO UTE IN REVERSE.
12.3	22076l2207J510	050360 - NONGOMA TO VRYHEID		
				OME (DROP CAN BE MADE ONLY), PROCEED ALONG R618 AND ND RETURN ALONG FORWARD ROUTE IN REVERSE.
12.4	220761220761000	50361 - NONGOMA TO PONGOLA		
	MAGUDU ALON		OAD, ENTERING	ISS MAHLANGASI (DROP CAN BE MADE), AND PROCEED TO TO TOWN, AND TURN RIGHT TO THE APPROVED TAXI RANK IN
12.5	22076l22077Z10	050362 - NONGOMA TO MKHUZE		
	LEFT ALONG P2	34, AND PASS EKUTHOKOZENI (PICK-UPS IS MADE MKHUZE MAIN ROAD AND TURN LEFT TO APPROVE	SUBJECT TO CO	NCTION AND TAKE RIGHT ALONG R618 AT SIPHAMBANWENI, TURN NDITION 5 BELOW), PROCEED ALONG P234 TO N2 AND CROSS MKHUZE. OFFLOAD AND LOAD RETURN ALONG THE FORWARD
12.6	22076l2207XJ10	050363 - NONGOMA TO EMPANGENI		
	(NO PICK AND E MADE, NO PICK LOAD AND RET	ROP MADE), PROCEED TO MATUBATUBA, AT THE N: UPS). PROCEED ALONG R34 TO EMPANGENI AND D JRN ALONG THE FORWARD ROUTE IN REVERSE.	2 JUNCTION, TU	RN RIGHT ALONG R618, AND PASS ALONG BUXEDEN AND HLABISA RN RIGHT INTO N2 AND PROCEED TO RICHARDS BAY (DROP IS PASSENGERS AT 'B' RANK AND PROCEED TO 'A' RANK. OFF-LOAD,
	WILL BE MADE	IA TAXI RANK, TURN RIGHT ALONG R66 AND PASS U	ONLY), AND PRO	OR DROP) AND PROCEED TO MELMOTH ALONG R66 AND DROP DCEED ALONG R34 TO EMPANGENI. OFFLOAD AND LOAD AT
12.7	22076I11008Z10	050364 - NONGOMA TO JOHANNESBURG		
	AND PASS VRYI PICK UP OR DR PICK), TURN LE INTO N3 SUBWA AND TURN LEFT	HEID AND CROSS OVER INTO R33; AT BLOOD RIVIER OP WILL BE MADE). AT NEWCASTLE TURN RIGHT IN FT INTO R23 AND PROCEED TO STANDERTON, HEID Y AND TURN RIGHT INTO N3. PROCEED ALONG N3 T INTO M2. PROCEED ALONG M2 AND TURN LEFT INT	T JUNCTION TU TO N11. PROCEE ELBERG AND BA TO JOHANNESBI TO RISSIK STREI	TO R618, PROCEED ALONG R618 INTO R69. PROCEED ALONG R69 IRN RIGHT INTO R34, AND PASS UTRECHT AND NEWCASTLE (NO ED ALONG N11 TO VOLKRUST (REFRESHMENT POINT) (NO PICK UP LFOUR (DROP CAN BE MADE, NO PICKS UPS), AND PROCEED JRG, AND PASS BOKSBURG, VOSLOORUS (NO PICK OR DROP) ET, INTO WOLMARANS STREET, TURN RIGHT INTO WANDERERS I RETURN ALONG THE FORWARD ROUTE IN REVERSE.

1		4		<b></b>
2		transport		GAZETTE
1		Department: Transport		LGKZNG39-2020-JAN
	SAUSTRANE SAUK	Province of KwaZulu-Natal		REGION: ALL
1)	Application Num	nber: APP0120356	2)	Gazette Number: LGKZNG39-2020-JAN
-,	Applicant: L MIY ID NO. 80041155 Association: SO ASSOCIATION		4)	Applicant Address: 1 FISKAAL PLACE WOODHAVEN DURBAN 4004
	Existing Licence ID NO. NOT APP	Holder: NOT APPLICABLE LICABLE	6)	Existing Licence Holder Address: NOT APPLICABLE
7)	Type of applicat	ion: NEW OPERATING LICENCE	8)	Operating Licence Number: NOTAVAILABLE
	Vehicle Type: M	INIBUS	10)	1 X 0 (SEATED) + 13 (STANDING)
11)	Region: DURBA			
12.1	FROM RANK (11 STREET PICK UF SIMELANE PICK PICK UP AND DF TRIP FROM BER PIXLEY KASEME AVENUE, LEFT II	P DROP, LEFT INTO BOSCOMBE PLACE AND ONTO MONTO UP AND DROP OFF, ONTO DAVID WEBSTER, INTO STEVE COP OFF, LEFT INTO KING DINIZULU ROAD PICK UP AND D EA ROAD TO RANK 112 A ADDINGTON HOSPITAL FROM BU STREET, RIGHT INTO MAHATMA GHANDI ROAD, LEFT INT NTO ERSKINE TERRACE INTO RANK 112A AT ADDINGTON	INTO RUT Y NAICKEF BIKO ROA ROP OFF EREA ROA TO BELL S HOSPITA	
12.2		142039 - BLUE LAGOON 112C TO BEREA ROAD THROUGH		
	INTO ARGYLE, L SOMTSEU ROAD PLAYFAIR, RIGH INTO ST ANDRE	EFT INTO PLAYFAIR ROAD, RIGHT INTO SANDOWN ROAD, ), RIGHT INTO PLAYFAIR LEFT INTO K E MASINGA ROAD, F T INTO DR. PRIXLEY KASEME ROAD, LEFT INTO MAHATM/	PICK UP RIGHT INT A GHANDI EN LEFT I	STOP, PICK UP AND DROP OFF, LEFT INTO SNELL PARADE, RIGHT AND DROP OFF, LEFT INTO SOL HARRIS CRESCENT, LEFT INTO D BOSCOMBE, LEFT INTO GILLESPIE STREET, RIGHT INTO RIGHT INTO ANTON LEMBEDE, LEFT INTO BROAD STREET, RIGHT NTO JOSEPH NDULI, LEFT INTO ANTO LEMBEDE STREET, ONTO REAS.
	RIGHT INTO PAR STOP FOR PICK WAY, LEFT INTO SOMTSEU ROAD INTO SNELL PAR	IK STREET PICK UP AND DROP OFF, RIGHT INTO ALEXANI UP?S AND DROP OFF?S, LEFT INTO JOSEPH NDULI STRE GILLESPIE STREET, RIGHT INTO BOSCOMBE PLACE, LEF , RIGHT INTO SOL HARRIS CRESCENT, RIGHT INTO SAND	DER STRE ET, RIGHT T INTO K.I OWN ROA	DROP OFF, RIGHT INTO PARK STREET PICK UP AND DROP OFF, IET, LEFT INTO ST ANDREWS STREET, STOP AT THE DESIGNATED INTO DR PIXLEY KASEME DROP OFF AND PICK UP ALONG THE E MASINGA ROAD, RIGHT INTO PLAYFAIR ROAD, LEFT INTO ID, LEFT INTO PLAYFAIR ROAD, RIGHT INTO ARGYLE ROAD, LEFT N RIGHT INTO SNELL PARADE, LEFT INTO RANK 112C. PICKING UP
	CASINO THE DE SANDOWN ROAI MASINGA ROAD RIGHT INTO JUL	IE LAGOON THROUGH PINE STREET TO BEREA ROAD (KII SIGNATED STOP, PICK UP AND DROP OFF, LEFT INTO SNI D, PICK UP AND DROP OFF, LEFT INTO SOL HARRIS CRES D, RIGHT INTO BOSCOMBE, ONTO MONTY NAICKER STREE	ELL PARAI CENT, LEI T, RIGHT I	LU)FROM RANK 112C ON SNELL PARADE, INTO SUN COAST DE, RIGHT INTO ARGYLE, LEFT INTO PLAYFAIR ROAD, RIGHT INTO TI INTO SOMTSEU ROAD, RIGHT INTO PLAYFAIR, LEFT INTO K.E NTO JOSEPH NDULI STREET, LEFT INTO DAVID WEBSTER STREET, /E BIKO ROAD, LEFT INTO BOTANIC GARDENS ROAD, LEFT INTO
				Y KASEME, LEFT INTO GILLESPIE STREET, RIGHT INTO BOSCOMBE A ROAD, RIGHT INTO PLAYFAIR ROAD, LEFT INTO SOMTSEU, RIGHT
12.3	2206LS2206LS00	142041 - RANK 112B BEREA ROAD TO 112A ADDINGTON H	IOSPITAL	
	ALEXANDER STE STREET, RIGHT LEFT INTO PRIM	REET, LEFT INTO ST ANDREWS STREET, STOP AT THE DE INTO DR. PIXLEY KASEME DROP OFF AND PICK UP ALON(	SIGNATEI G THE WA	TI INTO PARK STREET PICK UP AND DROP OFF, RIGHT INTO D STOP FOR PICK UPS AND DROP OFFS, LEFT INTO JOSEPH NDULI Y, RIGHT INTO MAHATMA GHANDI ROAD, THEN LEFT BELL STREET NE TERRACE, ONTO RANK 112A ADDINGTON HOSPITAL. PICK UP
	STREET PICK AN AVENUE, PICK U LEFT INTO KING	ID DROP, LEFT INTO DR. PIXLEY KASEME, LEFT INTO MAH P AND DROP OFF, LEFT INTO M.L SULTAN, LEFT INTO STE DINIZULU ROAD PICK UP AND DROP OFF OPPOSITE BER	IATMA GH EVE BIKO, EA CENTF	TO RUTHERFORD STREET PICK AND DROP, RIGHT INTO GILLESPIE IANDI, RIGHT INTO ANTON LEMBEDE, RIGHT INTO JULIUS NYERERE LEFT INTO BOTANIC GARDENS ROAD PICK UP AND DROP OFF, IE ON BEREA ROAD ( KING DINIZULU ROAD).
12.4	FROM RANK 112 ALEXANDER STE RIGHT INTO DR K.E MASINGA RO LEFT INTO PLAY	REET, LEFT INTO ST ANDREWS STOP AT THE DESIGNATE PIXLEY KASEME DROP OFF AND PICK UP ALONG THE WA DAD, RIGHT INTO PLAYFAIR ROAD, LEFT INTO SOMTSEU F	ROP OFF D STOP F Y, LEFT IN ROAD, RIG	, RIGHT INTO PARK STREET PICK UP AND DROP OFF, RIGHT INTO DR PICK UPS AND DROP OFFS, LEFT INTO JOSEPH NDULI STREET, ITO GILLESPIE STREET, RIGHT INTO BOSCOMBE PLACE, LEFT INTO HT INTO SOL HARRIS CRESCENT, RIGHT INTO SANDOWN ROAD, , RIGHT INTO DESIGNATED STOP AT SUNCOAST CASINO, THEN
	INTO ARGYLE, L SOMTSEU ROAD PLAYFAIR RIGHT INTO ST ANDRE	EFT INTO PLAYFAIR ROAD, RIGHT INTO SANDOWN ROAD, ), RIGHT INTO PLAYFAIR, LEFT INTO K.E MASINGA ROAD, 1 INTO DR. PIXLEY KASEME ROAD, LEFT INTO MAHATMA (	PICK UP RIGHT INT HANDI, R FT INTO	STOP, PICK UP AND DROP OFF, LEFT INTO SNELL PARADE, RIGHT AND DROP OFF, LEFT INTO SOL HARRIS CRESCENT LEFT INTO O BOSCOMBE, LEFT INTO GILLESPIE STREET, RIGHT INTO IGHT INTO ANTON LEMBEDE, LEFT INTO BROAD STREET, RIGHT JOSEPH NDULI, LEFT INTO ANTON LEMBEDE STREET, RIGHT INTO 112B.

1		transport		GAZETTE
2		Department:		
		Transport		REGION: ALL
	ALASSINGUE SALVE	Province of KwaZulu-Natal		REGION: ALL
1)	••	nber: APP0120358	2)	Gazette Number: LGKZNG39-2020-JAN
3)	Applicant: L MIN ID NO. 8004115		4)	Applicant Address: 1 FISKAAL PLACE
	Association: SC ASSOCIATION	OUTH & NORTH BEACH ADDINGTON TAXI		WOODHAVEN DURBAN 4004
5)	Existing Licence ID NO. NOT APP	e Holder: NOT APPLICABLE <sup>2</sup> LICABLE	6)	Existing Licence Holder Address: NOT APPLICABLE
7)		tion: NEW OPERATING LICENCE	8)	Operating Licence Number: NOTAVAILABLE
9)	Vehicle Type: M		10)	1 X 15 (SEATED) + 0 (STANDING)
11)	Region: DURBA			
12.1	FROM RANK (1 STREET PICK U SIMELANE PICK PICK UP AND DF TRIP FROM BER PIXLEY KASEME	P DROP, LEFT INTO BOSCOMBE PLACE AND ONTO MON UP AND DROP OFF, ONTO DAVID WEBSTER, INTO STEV ROP OFF, LEFT INTO KING DINIZULU ROAD PICK UP AND REA ROAD TO RANK 112 A ADDINGTON HOSPITAL FROM I	T INTO RUT TY NAICKER E BIKO ROA DROP OFF BEREA ROA NTO BELL S <sup>-</sup>	HERFORD STREET PICK AND DROP, RIGHT INTO GILLESPIE , PICK UP AND DROP ALONG THE WAY, RIGHT INTO STALWART D, PICK UP AND DROP OFF. LEFT INTO BOTANIC GARDENS ROAD OPPOSITE BEREA CENTRE ON KING DINIZULU ROAD. RETURN D (KING DINIZULU ROAD) OPPOSITE BEREA CENTRE, ONTO REET, LEFT INTO PRINCE STREET RIGHT INTO SOUTH BEACH L. PICKING UP AND DROPPING OFF ALONG THE WAY.
12.2	2206LS2206LS00	0142039 - BLUE LAGOON 112C TO BEREA ROAD THROUG	GH ST ANDR	EWS.
	INTO ARGYLE, L SOMTSEU ROAL PLAYFAIR, RIGH INTO ST ANDRE	.EFT INTO PLAYFAIR ROAD, RIGHT INTO SANDOWN ROA D, RIGHT INTO PLAYFAIR LEFT INTO K E MASINGA ROAD, IT INTO DR. PRIXLEY KASEME ROAD, LEFT INTO MAHATM	D, PICK UP A , RIGHT INTO MA GHANDI, THEN LEFT II	STOP, PICK UP AND DROP OFF, LEFT INTO SNELL PARADE, RIGHT AND DROP OFF, LEFT INTO SOL HARRIS CRESCENT, LEFT INTO D BOSCOMBE, LEFT INTO GILLESPIE STREET, RIGHT INTO RIGHT INTO ANTON LEMBEDE, LEFT INTO BROAD STREET, RIGHT NTO JOSEPH NDULI, LEFT INTO ANTO LEMBEDE STREET, ONTO EAS.
	RIGHT INTO PAR STOP FOR PICK WAY, LEFT INTO SOMTSEU ROAL INTO SNELL PAR	RK STREET PICK UP AND DROP OFF, RIGHT INTO ALEXAI UP?S AND DROP OFF?S, LEFT INTO JOSEPH NDULI STR O GILLESPIE STREET, RIGHT INTO BOSCOMBE PLACE, LE D, RIGHT INTO SOL HARRIS CRESCENT, RIGHT INTO SAN	NDER STRE REET, RIGHT EFT INTO K.E IDOWN ROA	ROP OFF, RIGHT INTO PARK STREET PICK UP AND DROP OFF, ET, LEFT INTO ST ANDREWS STREET, STOP AT THE DESIGNATED INTO DR PIXLEY KASEME DROP OFF AND PICK UP ALONG THE EMASINGA ROAD, RIGHT INTO PLAYFAIR ROAD, LEFT INTO D, LEFT INTO PLAYFAIR ROAD, RIGHT INTO ARGYLE ROAD, LEFT INTO SNELL PARADE, LEFT INTO RANK 112C. PICKING UP
	ALTERNATIVE ROUTE FROM 112C BLUE LAGOON THROUGH PINE STREET TO BEREA ROAD (KING DINIZULU)FROM RANK 112C ON SNELL PARADE, INTO SUN COAST CASINO THE DESIGNATED STOP, PICK UP AND DROP OFF, LEFT INTO SNELL PARADE, RIGHT INTO ARGYLE, LEFT INTO PLAYFAIR ROAD, RIGHT INT SANDOWN ROAD, PICK UP AND DROP OFF, LEFT INTO SOL HARRIS CRESCENT, LEFT INTO SOMTSEU ROAD, RIGHT INTO PLAYFAIR, LEFT INTO K.E MASINGA ROAD, RIGHT INTO BOSCOMBE, ONTO MONTY NAICKER STREET, RIGHT INTO JOSEPH NDULI STREET, LEFT INTO DAVID WEBSTER STREE RIGHT INTO JULIUS NYERERE AVENUE, ONTO CENTENARY ROAD, LEFT INTO STEVE BIKO ROAD, LEFT INTO BOTANIC GARDENS ROAD, LEFT INTO KING DINIZULU, DROPPING OFF ALONG THE WAY.			DE, RIGHT INTO ARGYLE, LEFT INTO PLAYFAIR ROAD, RIGHT INTO TI NTO SOMTSEU ROAD, RIGHT INTO PLAYFAIR, LEFT INTO K.E NTO JOSEPH NDULI STREET, LEFT INTO DAVID WEBSTER STREET,
	RETURN: FROM PLACE, PICKING ROAD.	KING DINIZULU ROAD, OPPOSITE BEREA CENTRE ONTO OF AND DROPPING OFF ALONG THE WAY. LEFT INTO K	D DR. PIXLEY	Y KASEME, LEFT INTO GILLESPIE STREET, RIGHT INTO BOSCOMBE ROAD, RIGHT INTO PLAYFAIR ROAD, LEFT INTO SOMTSEU, RIGHT
12.3	2206LS2206LS00	0142041 - RANK 112B BEREA ROAD TO 112A ADDINGTON	HOSPITAL.	
	ALEXANDER ST STREET, RIGHT LEFT INTO PRIN	REET, LEFT INTO ST ANDREWS STREET, STOP AT THE D INTO DR. PIXLEY KASEME DROP OFF AND PICK UP ALOI	DESIGNATED	IT INTO PARK STREET PICK UP AND DROP OFF, RIGHT INTO STOP FOR PICK UPS AND DROP OFFS, LEFT INTO JOSEPH NDULI Y, RIGHT INTO MAHATMA GHANDI ROAD, THEN LEFT BELL STREET NE TERRACE, ONTO RANK 112A ADDINGTON HOSPITAL. PICK UP
	STREET PICK A AVENUE, PICK U LEFT INTO KING	ND DROP, LEFT INTO DR. PIXLEY KASEME, LEFT INTO M/ JP AND DROP OFF, LEFT INTO M.L SULTAN, LEFT INTO S DINIZULU ROAD PICK UP AND DROP OFF OPPOSITE BE	AHÁTMA GH TEVE BIKO, REA CENTR	TO RUTHERFORD STREET PICK AND DROP, RIGHT INTO GILLESPIE ANDI, RIGHT INTO ANTON LEMBEDE, RIGHT INTO JULIUS NYERERE LEFT INTO BOTANIC GARDENS ROAD PICK UP AND DROP OFF, E ON BEREA ROAD ( KING DINIZULU ROAD).
12.4	FROM RANK 112 ALEXANDER ST RIGHT INTO DR K.E MASINGA R LEFT INTO PLAY	REET, LEFT INTO ST ANDREWS STOP AT THE DESIGNAT PIXLEY KASEME DROP OFF AND PICK UP ALONG THE W OAD, RIGHT INTO PLAYFAIR ROAD, LEFT INTO SOMTSEU	DROP OFF ED STOP FO AY, LEFT IN ROAD, RIG	RIGHT INTO PARK STREET PICK UP AND DROP OFF, RIGHT INTO DR PICK UPS AND DROP OFFS, LEFT INTO JOSEPH NDULI STREET, TO GILLESPIE STREET, RIGHT INTO BOSCOMBE PLACE, LEFT INTO HT INTO SOL HARRIS CRESCENT, RIGHT INTO SANDOWN ROAD, RIGHT INTO DESIGNATED STOP AT SUNCOAST CASINO, THEN
	INTO ARGYLE, L SOMTSEU ROAL PLAYFAIR RIGH INTO ST ANDRE	.EFT INTO PLAYFAIR ROAD, RIGHT INTO SANDOWN ROA D, RIGHT INTO PLAYFAIR, LEFT INTO K.E MASINGA ROAD T INTO DR. PIXLEY KASEME ROAD, LEFT INTO MAHATMA	D, PICK UP A D, RIGHT INT A GHANDI, R LEFT INTO J	STOP, PICK UP AND DROP OFF, LEFT INTO SNELL PARADE, RIGHT AND DROP OFF, LEFT INTO SOL HARRIS CRESCENT LEFT INTO O BOSCOMBE, LEFT INTO GILLESPIE STREET, RIGHT INTO IGHT INTO ANTON LEMBEDE, LEFT INTO BROAD STREET, RIGHT IOSEPH NDULI, LEFT INTO ANTON LEMBEDE STREET, RIGHT INTO 112B.

		transport		GAZETTE
3		Department:		LGKZNG39-2020-JAN
4	ANNUMALE SUIT	Transport Province of KwaZulu-Natal		REGION: ALL
1)	Application Nun	nber: APP0120359	2)	Gazette Number: LGKZNG39-2020-JAN
	Applicant: L MIY ID NO. 80041155 Association: SC ASSOCIATION		4)	Applicant Address: 1 FISKAAL PLACE WOODHAVEN DURBAN 4004
5)	Existing Licence ID NO. NOT APP	Benoten Holder: NOT APPLICABLE	6)	Existing Licence Holder Address: NOT APPLICABLE
7)	Type of applicat	ion: NEW OPERATING LICENCE	8)	Operating Licence Number: NOTAVAILABLE
9)	Vehicle Type: M		10)	1 X 15 (SEATED) + 0 (STANDING)
11)	Region: DURBA			
12.1	FROM RANK (11 STREET PICK UF SIMELANE PICK PICK UP AND DF TRIP FROM BER PIXLEY KASEME	<sup>2</sup> DROP, LEFT INTO BOSCOMBE PLACE AND ONTO MONT UP AND DROP OFF, ONTO DAVID WEBSTER, INTO STEVE GOP OFF, LEFT INTO KING DINIZULU ROAD PICK UP AND EA ROAD TO RANK 112 A ADDINGTON HOSPITAL FROM E	TINTO RUTI TY NAICKER E BIKO ROA DROP OFF BEREA ROA TO BELL ST	HERFORD STREET PICK AND DROP, RIGHT INTO GILLESPIE t, PICK UP AND DROP ALONG THE WAY. RIGHT INTO STALWART D, PICK UP AND DROP OFF. LEFT INTO BOTANIC GARDENS ROAD OPPOSITE BEREA CENTRE ON KING DINIZULU ROAD. RETURN D (KING DINIZULU ROAD) OPPOSITE BEREA CENTRE, ONTO TREET, LEFT INTO PRINCE STREET RIGHT INTO SOUTH BEACH L. PICKING UP AND DROPPING OFF ALONG THE WAY.
12.2	2206LS2206LS00	142039 - BLUE LAGOON 112C TO BEREA ROAD THROUG	H ST ANDR	EWS.
	INTO ARGYLE, L SOMTSEU ROAE PLAYFAIR, RIGH INTO ST ANDRE	EFT INTO PLAYFAIR ROAD, RIGHT INTO SANDOWN ROAD D, RIGHT INTO PLAYFAIR LEFT INTO K E MASINGA ROAD, T INTO DR. PRIXLEY KASEME ROAD, LEFT INTO MAHATM	), PICK UP / RIGHT INT( 1A GHANDI, HEN LEFT II	STOP, PICK UP AND DROP OFF, LEFT INTO SNELL PARADE, RIGHT AND DROP OFF, LEFT INTO SOL HARRIS CRESCENT, LEFT INTO D BOSCOMBE, LEFT INTO GILLESPIE STREET, RIGHT INTO RIGHT INTO ANTON LEMBEDE, LEFT INTO BROAD STREET, RIGHT NTO JOSEPH NDULI, LEFT INTO ANTO LEMBEDE STREET, ONTO (EAS.
	RIGHT INTO PAR STOP FOR PICK WAY, LEFT INTO SOMTSEU ROAD INTO SNELL PAR	RK STREET PICK UP AND DROP OFF, RIGHT INTO ALEXAN UP?S AND DROP OFF?S, LEFT INTO JOSEPH NDULI STR GILLESPIE STREET, RIGHT INTO BOSCOMBE PLACE, LE ), RIGHT INTO SOL HARRIS CRESCENT, RIGHT INTO SAN	NDER STRE EET, RIGHT FT INTO K.E DOWN ROA	ROP OFF, RIGHT INTO PARK STREET PICK UP AND DROP OFF, ET, LEFT INTO ST ANDREWS STREET, STOP AT THE DESIGNATED INTO DR PIXLEY KASEME DROP OFF AND PICK UP ALONG THE E MASINGA ROAD, RIGHT INTO PLAYFAIR ROAD, LEFT INTO D, LEFT INTO PLAYFAIR ROAD, RIGHT INTO ARGYLE ROAD, LEFT N RIGHT INTO SNELL PARADE, LEFT INTO RANK 112C. PICKING UP
	CASINO THE DE SANDOWN ROAI MASINGA ROAD RIGHT INTO JUL	JE LAGOON THROUGH PINE STREET TO BEREA ROAD (K SIGNATED STOP, PICK UP AND DROP OFF, LEFT INTO SN D, PICK UP AND DROP OFF, LEFT INTO SOL HARRIS CRE , RIGHT INTO BOSCOMBE, ONTO MONTY NAICKER STRE!	IELL PARAI SCENT, LEF ET, RIGHT I	LU)FROM RANK 112C ON SNELL PARADE, INTO SUN COAST DE, RIGHT INTO ARGYLE, LEFT INTO PLAYFAIR ROAD, RIGHT INTO FT INTO SOMTSEU ROAD, RIGHT INTO PLAYFAIR, LEFT INTO K.E NTO JOSEPH NDULI STREET, LEFT INTO DAVID WEBSTER STREET, 'E BIKO ROAD, LEFT INTO BOTANIC GARDENS ROAD, LEFT INTO
				Y KASEME, LEFT INTO GILLESPIE STREET, RIGHT INTO BOSCOMBE A ROAD, RIGHT INTO PLAYFAIR ROAD, LEFT INTO SOMTSEU, RIGHT
12.3	2206LS2206LS00	142041 - RANK 112B BEREA ROAD TO 112A ADDINGTON	HOSPITAL	
	ALEXANDER STI STREET, RIGHT LEFT INTO PRIN	REET, LEFT INTO ST ANDREWS STREET, STOP AT THE D INTO DR. PIXLEY KASEME DROP OFF AND PICK UP ALON	ESIGNATED	IT INTO PARK STREET PICK UP AND DROP OFF, RIGHT INTO ) STOP FOR PICK UPS AND DROP OFFS, LEFT INTO JOSEPH NDULI Y, RIGHT INTO MAHATMA GHANDI ROAD, THEN LEFT BELL STREET NE TERRACE, ONTO RANK 112A ADDINGTON HOSPITAL. PICK UP
	STREET PICK AN AVENUE, PICK U	ND DROP, LEFT INTO DR. PIXLEY KASEME, LEFT INTO MA	HATMA GH EVE BIKO,	TO RUTHERFORD STREET PICK AND DROP, RIGHT INTO GILLESPIE ANDI, RIGHT INTO ANTON LEMBEDE, RIGHT INTO JULIUS NYERERE LEFT INTO BOTANIC GARDENS ROAD PICK UP AND DROP OFF, E ON BEREA ROAD ( KING DINIZULU ROAD).
12.4	FROM RANK 112 ALEXANDER STI RIGHT INTO DR K.E MASINGA RO LEFT INTO PLAY	REET, LEFT INTO ST ANDREWS STOP AT THE DESIGNATI PIXLEY KASEME DROP OFF AND PICK UP ALONG THE W/ DAD, RIGHT INTO PLAYFAIR ROAD, LEFT INTO SOMTSEU	DROP OFF ED STOP FO AY, LEFT IN ROAD, RIG	, RIGHT INTO PARK STREET PICK UP AND DROP OFF, RIGHT INTO DR PICK UPS AND DROP OFFS, LEFT INTO JOSEPH NDULI STREET, TO GILLESPIE STREET, RIGHT INTO BOSCOMBE PLACE, LEFT INTO HT INTO SOL HARRIS CRESCENT, RIGHT INTO SANDOWN ROAD, , RIGHT INTO DESIGNATED STOP AT SUNCOAST CASINO, THEN
	INTO ARGYLE, L SOMTSEU ROAD PLAYFAIR RIGH INTO ST ANDRE	EFT INTO PLAYFAIR ROAD, RIGHT INTO SANDOWN ROAD ), RIGHT INTO PLAYFAIR, LEFT INTO K.E MASINGA ROAD T INTO DR. PIXLEY KASEME ROAD, LEFT INTO MAHATMA	), PICK UP / RIGHT INT GHANDI, R LEFT INTO	STOP, PICK UP AND DROP OFF, LEFT INTO SNELL PARADE, RIGHT AND DROP OFF, LEFT INTO SOL HARRIS CRESCENT LEFT INTO O BOSCOMBE, LEFT INTO GILLESPIE STREET, RIGHT INTO IGHT INTO ANTON LEMBEDE, LEFT INTO BROAD STREET, RIGHT IOSEPH NDULI, LEFT INTO ANTON LEMBEDE STREET, RIGHT INTO 112B.

		<b>transport</b> Department: Transport Province of KwaZulu-Natal		GAZETTE LGKZNG39-2020-JAN REGION: ALL
1)	Application Nur	nber: APP0120443	2)	Gazette Number: LGKZNG39-2020-JAN
3)	Applicant: MB N ID NO. 65062255 Association: LIN		4)	Applicant Address: D303 NTUZUMA T/SHIP PO NTUZUMA 4360
5)	Existing Licence ID NO. NOT APP	e Holder: NOT APPLICABLE PLICABLE	6)	Existing Licence Holder Address: NOT APPLICABLE
7)	Type of applicat	tion: NEW OPERATING LICENCE	8)	Operating Licence Number: NOTAVAILABLE
9)	Vehicle Type: M		10)	1 X 15 (SEATED) + 0 (STANDING)
11)	Region: GREAT	ER NORTH		
12.1		0049182 - LINDELANI TO DURBAN		
	INTO STREET N NO.106583, RIGI INTO NEWLAND ROAD (M21).	RMAL RANK (KWANDLANZI) ON NEW ROAD, ALONG NE 0.106604), RIGHT INTO STREET NO.106487, ALONG ST TI INTO INGCEBO DRIVE, LEFT INTO NEWLANDS EXPF S EXPRESS WAY, LEFT INTO CASTLEHILL DRIVE, LEF	REET NO.1064 RESS WAY, RIC T INTO HILLDA	INTO VXAMU AVENUE, OR, (RIGHT INTO DUKUZA STREET, LEFT 87, TURN RIGHT INTO STREET NO.106585, INTO STREET 3HT INTO KHANGELA STREET, ALONG KHANGELA STREET, RIGHT LE DRIVE, RIGHT INTO BRIARDALE DRIVE, RIGHT INTO INANDA EW ROAD, LEFT INTO NEWLANDS EXPRESS WAY, TURN RIGHT
	RETURN ALONG	THE SAME ROUTE TO NEWLANDS EXPRESS WAY, TU	JRN RIGHT INT STREET, ALOI	D TO EMOLWENI CEMETERY, CONTINUE UNTIL THE QUARRY AND O NEWLANDS EXPRESS WAY, TURN RIGHT INTO DUKUZA ROAD, NG KHANGELA STREET, RIGHT INTO NEWLANDS EXPRESS WAY, DRIVE, RIGHT INTO INANDA ROAD (M21).
	STREET, INTO V 106583, RIGHT I INTO NEWLAND ROAD (21).	'XAMU AVENUE, RIGHT INTO STREET NO 106487, ALOI NTO INGCEBO DRIVE, LEFT INTO NEWLANDS EXPRES	NG STREET NC S WAY, RIGHT I INTO HILLDA	NEAR NEWLANDS EXPRESS WAY (DIRT ROAD), ALONG DUKUZA ) 106487, TURN RIGHT INTO STREET NO 106585, INTO STREET NO INTO KHANGELA STREET, ALONG KHANGELA STREET, RIGHT LE DRIVE, RIGHT INTO BRIADALE DRIVE, RIGHT INTO INANDA
	UMGENI ROAD	ROUTE M21), INTO INANDA HIGHWAY, BACK INTO INANDA RO/	REET, LÉFT INT	SEA COWALAKE ROAD, RIGHT INTO NORTH COAST ROAD, INTO O LEOPOLD STREET, RIGHT INTO WARWICK AVENUE, LEFT INTO
	(M19), ALONG M EASTBOUND, AI	M21), INTO INANDA HIGHWAY, BACK INTO INANDA RO/ 19, RIGHT INTO ALPINE ROAD (M10), INTO BRICKFIELE .ONG THE N3, INTO COMMERCIAL RAO, LEFT INTO FIE	D RÒAD, RIGHI LD STREET, A	IT INTO AN ON RAMP TO THE N2, LEFT INTO NEW UMGENI ROAD T INTO RANDLES ROAD, LEFT INTO AN ON RAMP TO THE N3, ND PROCEED TO SOLDIERS WAY TAXI RANK, OR ALONG FIELD ETNA AND PROCEED TO WARWICK AVENUE/CANONGATE ROAD
	OFF-RAMP, ALC INTO LEOPOLD RANK.	21), INTO INANDA HIGHWAY, BACK INTO INANDA ROAE NG THE N3, INTO COMMERCIAL ROAD, LEFT INTO FIE	LD STREET AN ETNA LANE AN	INTO THE ON RAMP TO THE N2, ALONG THE N2, LEFT INTO N3 ID PROCEED TO SOLDIERS WAY, OR ALONG FIELD STREET, LEFT D PROCEED TO WARWICK AVENUE/CANONGATE ROAD TAXI . A, B OR C.
	UMGENI ROAD,	M21), INTO INANDA HIGHWAY, BACK INTO INANDA RO/ INTO SOLDIERS WAY, RIGHT INTO FIELD STREET AND	PROCEED TO	SEA COW LAKE ROAD, RIGHT INTO NORTH COAST ROAD, INTO SOLDIERS WAY TAXI RANK, OR ALONG FIELD STREET, LEFT INTO DING TO WARWICK AVENUE/CANONGATE ROAD TAXI RANK. A, B
	(M19), ALONG M EASTBOUND, AI	M21) INTO INANDA HIGHWAY, BACK INTO INANDA ROA 19, RIGHT INTO ALPINE ROAD (M10), INTO BRICKFIEL ONG THE N5, INTO COMMERCIAL ROAD, LEFT INTO F NTO LEOPOLD STREET, RIGHT INTO WARWICK AVENI K.	AD ROAD, RIG	T INTO AN ON-RAMP TO THE N2, LEFT INTO NEW UMGENI ROAD HT INTO RANDLES ROAD, LEFT INTO AN ON-RAMPT O THE N3, AND PROCEED TO SOLDIERS WAY TAXI RANK, OR ALONG FIELD ETNA LANE PROCEEDING TO WARWICK AVENUE/CANONGATE
	INANDA ROAD ( N3 OFF-RAMP, A	M21) INTO INANDA HIGHWAY, BACK INTO INANDA ROA ALONG THE N3, INTO COMMERCIAL ROAD, LEFT INTO	FIELD STREET	T INTO AN ON-RAMP TO THE N2, ALONG THE N2, LEFT INTO THE AND PROCEED TO SOLDIERS WAY, OR. ALONG FIELD STREET, JE AND PROCEED TO WARWICK AVENUE/ CANONGATE ROAD TAXI
12.2	2206MK2206M10	00049179 - LINDELANI TO POINT		
	INTO UMGENI R STREET, LEFT II SOLDIERS WAY	OAD, LEFT INTO ARGYLE ROAD, RIGHT INTO BRICKHII NTO ORDINANCE ROAD, LEFT INTO SOLDIERS WAY, R	ll road, înto Ight into qu	), INTO SEA COW LAKE ROAD, RIGHT ITNO NORTH COAST ROAD, POINT ROAD, RIGHT INTO BAY TERRACE, RIGHT INTO STANGER EEN STREET, RIGHT INTO FIELD STREET, AND PROCEED TO K AVENUE, LEFT INTO ETNA LANE AND PROCEED TO WARWICK
12.3	INANDA ROAD ( UMGENI ROAD( INTO STANGER PROCEED TO S	R102), LEFT INTO ARGYLE ROAD, RIGHT INTO BRICKH STREET, LEFT INTO ORDNANCE ROAD, LEFT INTO SO	ILL ROAD, INTO	SEA COW LAKE ROAD, RIGHT INTO NORTH COAST ROAD, INTO D POINT, INTO POINT ROAD, RIGHT INTO BAY TERRACE, RIGHT RIGHT INTO QUEEN STREET, RIGHT INTO FIELD STREET, AND INTO WARWICK AVENUE, LEFT INTO ETNA LANE AND PROCEED TO

No. 2163 121



transport Department:


GAZETTE LGKZNG39-2020-JAN

**REGION: ALL** 

2206MK2206MK00049172 - LINDELANI TO KWAMASHU STATION - TOWN CENTRE. 12.4 FROM LINDELANI TAXI RANK ALONG THE ROUTES DETAILED ABOVE WITHIN LINDELANI AREA, INTO NEWLANDS EXPRESS WAY, LEFT INTO MPANGELE ROAD, LEFT INTO MALANDELA ROAD AND PROCEED ALONG MALANDELA ROAD TO KWAMASHU MAIN / MALANDELA ROAD TAXI RANK AT THE TOWN CENTRE DIRECT AND RETURN ALONG THE SAME ROUTE IN REVERSE. 2206MK2206RK00049180 - LINDELANI TO PINETOWN. 12.5 FROM INANDA ROAD (M21), INTO INANDA HIGHWAY, BACK INTO INANDA ROAD (M21), RIGHT INTO THE ON-RAMP TO THE N2, RIGHT INTO UMGENI ROAD (M19), ALONG M19,, TURN RIGHT INTO BLAIR ATHOLL ROAD (M32), INTO SHEPSTONE ROAD (M32), OR LEFT INTO CHELSEA AVENUE. LEFT INTO ESCOM ROÁD, RIGHT INTO ST. JOHN'S AVENUE, RIGHT INTO OLD MAIN ROAD, LEFT INTO CROMPTON ROAD, RIGHT INTO HILL STREET AND PROCEED TO THE END POINT DIRECT AND RETURN. 2.2 ALONG THE ABOVE ROUTES, INTO OLD MAIN ROAD, INTO RICHMOND ROAD, RIGHT INTO ALEXANDER ROAD, LEFT INTO ALBERT STREET, RIGHT INTO MALCOLM ROAD, RIGHT INTO CIRCUIT ROAD, INTO KYALAMI ROAD, RIGHT INTO HILLCLIMB ROAD, LEFT INTO TRAFFORD ROAD, RIGHT INTO ALEXANDER ROAD, TO THE END POINT ON ALEXANDER ROAD DIRECT AND RETURN. 12.6 2206MK2206S900049181 - LINDELANI TO KWAMASHU STATION - TOWN CENTRE ALONG THE ROUTES DETAILED ABOVE WITHIN LINDELANI AREA (A, B OR C), INTO NEWLANDS EXPRESS WAY, LEFT INTO MPANGELE ROAD, LEFT INTO MALANDELA ROAD AND PROCEED ALONG MALANDELA ROAD TO KWAMASHU MAIN / MALANDELA ROAD TAXI RANK AT THE TOWN CENTRE DIRECT AND RETURN ALONG THE SAME ROUTE IN REVERSE. 12.7 2206MK2206U800049183 - LINDELANI TO UMHLANGA ROCKS ALONG THE ROUTES DESCRIBED IN (A, B OR C) ABOVE, INTO NEWLANDE EXPRESS WAY, LEFT INTO MPANGELE ROAD, ALONG MPANGELE ROAD, LEFT INTO MALANDELA ROAD, ALONG MALANDELA ROAD, RIGHT INTO THE ON-RAMP TO KWAMASHU HIGHWAY (M25), ALONG M25 INTO R102, LEFT INTO RINALDO ROAD, LEFT INTO UMHLANGA ROCKS DRIVE (M12), INTO LIGHTHOUSE ROAD TO AN APPROVED TAXI RANK ON TANAGER WAY ALTERNATIVE ROUTE. FROM KWAMASHU HIGHWAY (M25), LEFT INTO THE ON-RAMP TO THE NATIONAL ROUTE (N2), ALONG THE N2, LEFT INTO THE OFF-RAMP TO M41, RIGHT ITNO M41, ALONG M41, LEFT INTO UMHLANGA ROCKS DRIVE OFF-RAMP, TURN LEFT INTO UMHLANGA ROCKS DRIVE, ALONG UMHLANGA ROCKS DRIVE, TURN RIGHT INTO LIGHTHOUSE ROAD, LEFT INTO TANAGER WAY AND PROCEED TO THE END POINT ON TANAGER WAY DIRECT AND RETURN ALONG THE SAME ROUTE IN REVERSE. 12.8 2206MK2206U800049193 - LINDELANI TO UMHLANGA ROCKS FROM LINDELANI TAXI RANK, ALONG THE ROUTES DESCRIBED IN ABOVE, INTO NEWLANDS EXPRESS WAY, LEFT INTO MPANGELE ROAD, ALONG MPANGELE ROAD, LEFT INTO MALANDELA ROAD, ALONG MALANDELA ROAD, RIGHT INTO THE ON-RAMP TO KWAMASHU HIGHWAY (M25), ALONG M25 INTO R102, LEFT INTO RINALDO ROAD, LEFT INTO UMHLANGA ROCKS DRIVE, ALONG UMHLANGA ROCKS DRIVE (M12), INTO LIGHTHOUSE ROAD, LEFT INTO TANAGER WAY AND PROCEED TO AN APPROVED TAXI RANK ON TANAGER WAY DIRECT AND RETURN ALONG THE SAME ROUTE IN REVERSE ALTERNATE KWAMASHU HIGHWAY (M25), LEFT INTO THE ON-RAMP TO THE NATIONAL ROUTE (N2), ALONG THE N2, LEFT INTO THE OFF-RAMP TO M41, RIGHT INTO M41, ALONG M41, LEFT INTO UMHLANGA ROCKS DRIVE OFF-RAMP, TURN LEFT INTO UMHLANGA ROCKS DRIVE, ALONG UMHLANGA ROCKS DRIVE, TURN RIGHT INTO LIGHTHOUSE ROAD, LEFT INTO TANAGER WAY AND PROCEED TO THE APPROVED TAXI RANK ON TANAGER WAY DIRECT AND RETURN ALONG THE SAME ROUTE IN REVERSE 12.9 2206MK2209WC00049194 - LINDELANI TO ISIPINGO FROM LINDELANI TAXI RANK, ALONG THE ROUTES WITHIN LINDELANI AS PER 3,4 AND 5 DESCRIBED ABOVE, INTO INANDA ROAD (M21), INTO INANDA HIGHWAY, INTO INANDA ROAD, TURN RIGHT INTO THE N2 ON-RAMP, INTO THE N2, ALONG THE N2, TURN LEFT INTO PROSPECTON/ISIPINGO OFF-RAMP, TURN RIGHT INTO PROSPECTON ROAD (R102), ALONG PROSPECTON ROAD, TURN LEFT INTO OLD SOUTH COAST ROAD AND PROCEED TO THE APPROVED TAXI RANK IN ISIPINGO CENTRAL BUSINESS DISTRICT DIRECT AND RETURN ALONG THE SAME ROUTE IN REVERSE.

		transport		GAZETTE
2		Department:		
		Transport		REGION: ALL
	SAUR SAUR	Province of KwaZulu-Natal		
1)	Application Nun Applicant: SP M	nber: APP0120448	2)	Gazette Number: LGKZNG39-2020-JAN
3)	ID NO. 85032253		4)	Applicant Address: 2806 DRUMCASTLE NEWLANDS WEST, DURBAN KWA ZULU NATAL
5)	Existing Licence ID NO. NOT APP	e Holder: NOT APPLICABLE PLICABLE	6)	4037 Existing Licence Holder Address: NOT APPLICABLE
7)	Type of applicat	ion: NEW OPERATING LICENCE	8)	Operating Licence Number: NOTAVAILABLE
9)	Vehicle Type: M		3) 10)	1 X 13 (SEATED) + 0 (STANDING)
11)	Region: GREAT	ER NORTH		
12.1	FORWARD ROU FROM AN INFOF INTO STREET N NO.106583, RIGI INTO NEWLAND ROAD (M21). 1.2 FROM AN INI	RMAL RANK (KWANDLANZI) ON NEW ROAD, ALC 0.106604), RIGHT INTO STREET NO.106487, ALC 1T INTO INGCEBO DRIVE, LEFT INTO NEWLAND S EXPRESS WAY, LEFT INTO CASTLEHILL DRIV FORMAL RANK (KWANDLANZI ) LINDELANI ON N	DNG STREET NO.106 DS EXPRESS WAY, R VE, LEFT INTO HILLD NEW ROAD, ALONG N	ET INTO VXAMU AVENUE, OR, (RIGHT INTO DUKUZA STREET, LEFT 1487, TURN RIGHT INTO STREET NO.106585, INTO STREET IGHT INTO KHANGELA STREET, ALONG KHANGELA STREET, RIGHT ALE DRIVE, RIGHT INTO BRIARDALE DRIVE, RIGHT INTO INANDA NEW ROAD, LEFT INTO NEWLANDS EXPRESS WAY, TURN RIGHT
	RETURN ALONG	THE SAME ROUTE TO NEWLANDS EXPRESS V	NAY, TURN RIGHT IN NGELA STREET, ALC	D TO EMOLWENI CEMETERY, CONTINUE UNTIL THE QUARRY AND ITO NEWLANDS EXPRESS WAY, TURN RIGHT INTO DUKUZA ROAD, NIG KHANGELA STREET, RIGHT INTO NEWLANDS EXPRESS WAY, DRIVE, RIGHT INTO INANDA ROAD (M21).
	STREET, INTO V 106583, RIGHT II INTO NEWLAND ROAD (21).	XAMU AVENUE, RIGHT INTO STREET NO 10648 NTO INGCEBO DRIVE, LEFT INTO NEWLANDS E	37, ALONG STREET N EXPRESS WAY, RIGH /E, LEFT INTO HILLD	II NEAR NEWLANDS EXPRESS WAY (DIRT ROAD), ALONG DUKUZA IO 106487, TURN RIGHT INTO STREET NO 106585, INTO STREET NO T INTO KHANGELA STREET, ALONG KHANGELA STREET, RIGHT ALE DRIVE, RIGHT INTO BRIADALE DRIVE, RIGHT INTO INANDA
	UMGENI ROAD (	ROUTE M21), INTO INANDA HIGHWAY, BACK INTO INAN	ELD STREET, LEFT IN	O SEA COWALAKE ROAD, RIGHT INTO NORTH COAST ROAD, INTO ITO LEOPOLD STREET, RIGHT INTO WARWICK AVENUE, LEFT INTO
	(M19), ALONG M EASTBOUND, AL	M21), INTO INANDA HIGHWAY, BACK INTO INAN 19, RIGHT INTO ALPINE ROAD (M10), INTO BRIC .ONG THE N3, INTO COMMERCIAL RAO, LEFT IN	CKFIELD RÒAD, RIGH	HT INTO AN ON RAMP TO THE N2, LEFT INTO NEW UMGENI ROAD IT INTO RANDLES ROAD, LEFT INTO AN ON RAMP TO THE N3, AND PROCEED TO SOLDIERS WAY TAXI RANK, OR ALONG FIELD D ETNA AND PROCEED TO WARWICK AVENUE/CANONGATE ROAD
	OFF-RAMP, ALÒ INTO LEOPOLD RANK.	21), INTO INANDA HIGHWAY, BACK INTO INAND. NG THE N3, INTO COMMERCIAL ROAD, LEFT IN	NTO FIELD STREET A	T INTO THE ON RAMP TO THE N2, ALONG THE N2, LEFT INTO N3 ND PROCEED TO SOLDIERS WAY, OR ALONG FIELD STREET, LEFT ND PROCEED TO WARWICK AVENUE/CANONGATE ROAD TAXI S. A, B OR C.
	UMGENI ROAD, LEOPOLD STRE	M21), INTO INANDA HIGHWAY, BACK INTO INAN INTO SOLDIERS WAY, RIGHT INTO FIELD STRE	ET AND PROCEED T	D SEA COW LAKE ROAD, RIGHT INTO NORTH COAST ROAD, INTO O SOLDIERS WAY TAXI RANK, OR ALONG FIELD STREET, LEFT INTO EDING TO WARWICK AVENUE/CANONGATE ROAD TAXI RANK. A, B
	(M19), ALONG M EASTBOUND, AL STREET, LEFT II ROAD TAXI RAN	W21) INTO INANDA HIGHWAY, BACK INTO INANI 19, RIGHT INTO ALPINE ROAD (M10), INTO BRI ONG THE N5, INTO COMMERCIAL ROAD, LEFT NTO LEOPOLD STREET, RIGHT INTO WARWICK K.	CKFIELAD ROAD, RIG	HT INTO AN ON-RAMP TO THE N2, LEFT INTO NEW UMGENI ROAD 3HT INTO RANDLES ROAD, LEFT INTO AN ON-RAMPT O THE N3, "AND PROCEED TO SOLDIERS WAY TAXI RANK, OR ALONG FIELD D ETNA LANE PROCEEDING TO WARWICK AVENUE/CANONGATE
	N3 OFF-RAMP, A	M21) INTO INANDA HIGHWAY, BACK INTO INANI ALONG THE N3, INTO COMMERCIAL ROAD, LEF	T INTO FIELD STREE	HT INTO AN ON-RAMP TO THE N2, ALONG THE N2, LEFT INTO THE T AND PROCEED TO SOLDIERS WAY, OR. ALONG FIELD STREET, INE AND PROCEED TO WARWICK AVENUE/ CANONGATE ROAD TAXI
12.2	2206MK2206M10	0049179 - LINDELANI TO POINT		
	INTO UMGENI R STREET, LEFT II SOLDIERS WAY AVENUE/CANON	OAD, LEFT INTO ARGYLE ROAD, RIGHT INTO B NTO ORDINANCE ROAD, LEFT INTO SOLDIERS' TAXI RANK, OR, LEFT INTO LEOPOLD STREET, IGATE TAXI RANK.	RICKHILL ROAD, INT WAY, RIGHT INTO QI	1), INTO SEA COW LAKE ROAD, RIGHT ITNO NORTH COAST ROAD, O POINT ROAD, RIGHT INTO BAY TERRACE, RIGHT INTO STANGER UEEN STREET, RIGHT INTO FIELD STREET, AND PROCEED TO ICK AVENUE, LEFT INTO ETNA LANE AND PROCEED TO WARWICK
12.3	INANDA ROAD (I UMGENI ROAD(I INTO STANGER PROCEED TO S	R102), LEFT INTO ARGYLE ROAD, RIGHT INTO E STREET, LEFT INTO ORDNANCE ROAD, LEFT IN	BRICKHILL ROAD, INT NTO SOLDIERS WAY	O SEA COW LAKE ROAD, RIGHT INTO NORTH COAST ROAD, INTO TO POINT, INTO POINT ROAD, RIGHT INTO BAY TERRACE, RIGHT , RIGHT INTO QUEEN STREET, RIGHT INTO FIELD STREET, AND T INTO WARWICK AVENUE, LEFT INTO ETNA LANE AND PROCEED TO

No. 2163 123



		<b>transport</b> Department: Transport Province of KwaZulu-Natal		GAZETTE LGKZNG39-2020-JAN REGION: ALL	
1)	Application Nun	nber: APP0120457	2)	Gazette Number: LGKZNG39-2020-JAN	
3)	Applicant: ZW N ID NO. 69102753	/HLONGO	4)	Applicant Address: L 854 MSHIZA ROAD KWAMASHU DURBAN	
5)	Existing Licence ID NO. NOT APF	e Holder: NOT APPLICABLE PLICABLE	6)	4359 <b>Existing Licence Holder Address:</b> NOT APPLICABLE	
7)	Type of applicat	tion: NEW OPERATING LICENCE	8)	Operating Licence Number: NOTAVAILABLE	
9)	Vehicle Type: M		10)	1 X 15 (SEATED) + 0 (STANDING)	
11)	Region: DURBA	N CENTRAL			
12.1	21004R21004R0	0047727 - CATO MANOR TO DURBAN			
	ROUTE 2				
	INWARD JOURN FROM RANK NO	IEY 9. 70 (DURBAR ROAD) CATO MANOR TO DURBAN (VICTORI	IA STREET	TAXI STOP)	
	FROM RANK NO.70 ON DURBAR ROAD, ALONG DUNBAR ROAD, RIGHT INTO WIGGINS ROAD, LEFT INTO BELLAIR ROAD, RIGHT INTO JAN SMUTS HIGHWAY, LEFT INTO BRICKFIELD ROAD, LEFT INTO RANDLES ROAD, LEFT INTO AN ONRAMP TO THE WESTERN FREEWAY (N3), EASTBOUND, ALONG THE N3, LEFT INTO AN OFF-RAMP T BEREA ROAD NORTH, RIGHT INTO BOTANIC GARDENS ROAD, LEFT INTO BEREA ROAD SOUTH, INTO BEREA ROAD, INTO WEST STREET LEFT INTO FIELD STREET LEFT INTO QUEENS STREET RIGHT INTO VICTORIA STREET TO THE END OF POINT ON VICTORI STREET OPPOSITE SOLDIERS WAY BUS RANK.				
	ALTERNATIVE - ROUTE FROM RANK NO.70 ON DUNBAR ROAD ALONG DUNBAR ROAD, LEFT INTO BOOTH ROAD INTO FRANCOIS ROAD, LEFT INTO UMBILO ROAD [RIGHT IN BEREA ROAD INTO WEST STREET OR INTO GALE STREET, RIGHT INTO MOORE ROAD, LEFT INTO WARWICK AVENUE {ALONG WARWICK AVENUE, LEFT INTO CANONGATE ROAD AND PROCEED TO CANONGATE SOUTH TAXI RANK} OR {RIGHT INTO WEST STREET}} - LEFT INTO FILD STREET, LE INTO QUEEN STREET, RIGHT INTO VICTORIA STREET TO THE END POINT ON VICTORIA STREET OPPOSITE SOLDIERS WAY BUS RANK.				
		ROM PICKING UP ALONG BEREA ROAD SOUTH AND WEST	STREET		
12.2	21004R21004R0	0047783 - DURBAN METRO TO DURBAN METRO			
	INWARD JOURN FROM RANK NO	IEY 1.70 (DUNBAR ROAD) CATO MANOR TO DURBAN (CANONG	ATE SOUT	TH TAXI RANK)	
	HIGHWAY, LEFT ALONG THE N3,	FROM RANK NO.70 ON DUNBAR ROAD, ALONG DUNBAR ROAD, RIGHT INTO WIGGINS ROAD, LEFT INTO BELLAIR ROAD, RIGHT INTO JAN SMUTS HIGHWAY, LEFT INTO BRICKFIELD ROAD, LEFT INTO RANDLES ROAD, LEFT INTO AN ON-RAMP TO THE WESTERN FREEWAY, (N3), EASTBOUND, (N3), ALONG THE N3, LEFT INTO AN OFF-RAMP TO BEREA ROAD NORTH, ALONG BEREA ROAD NORTH, INTO OLD DUTCH ROAD, RIGHT INTO MARKET ROAD, RIGHT INTO LEOPOLD STREET, INTO CANONGATE ROAD AND PROCEED TO THE END POINT AT CANONGATE SOUTH TAXI RANK.			
	RETURN JOURN FROM CANONG	IEY ATE ROAD SOUTH TAXI RANK (DURBAN) TO STARTING PC	DINT: RANI	K NO:70 (DURBAR ROAD) CATO MANOR.	
	ROAD, RIGHT IN	TE ROAD, INTO WESTERN FREEWAY (N3), WESTBOUND, I ITO JAN SMUTS HIGHWAY, LEFT INTO BELLAIR ROAD, RIG TO RANK NO:70 ON DUNBAR ROAD.	LEFT INTO SHT INTO V	) AN OFF-RAMP TO BRICKFIELD ROAD, LEFT INTO BRICKFIELD WIGGINS ROAD, LEFT INTO DUNBAR ROAD, ALONG DUNBAR ROAD	
	RETURN JOURN FROM VICTORIA	IEY & STREET TAXI STOP TO STARTING POINT: RANK NO:70 (E	OUNBAR R	OAD) CATO MANOR.	
	CANONGATE RO RIGHT INTO JAN	DAD, INTO THE WESTERN FREEWAY (N3) WESTBOUND, LE	EFT INTO /	NTO RUSSEL STREET, LEFT INTO LEOPOLD STREET, INTO AN OFF-RAMP TO BRICKFIELD ROAD, LEFT INTO BRICKFIELD ROAD, IS ROAD, LEFT INTO DUNBAR ROAD, ALONG DUNBAR ROAD AND	

	1000			
		transport		GAZETTE
Q		Department:		LGKZNG39-2020-JAN
	ASSERTATE SALIS	Transport <b>Province of KwaZulu-Natal</b>		REGION: ALL
12.3	FROM RANK NC LEFT INTO UMK ROAD, AND PRO HIGHWAY, LEFT ALONG THE N3,	UBAAN DRIVE, RETURN ALONG UMKUBAA DCEED ALONG BELLAIR ROAD TO THE RA TINTO BRICKFIELD ROAD, LEFT INTO RAN	TO DURBAN (CANNON GATE SOUTH) D, CROSS OVER BOOTH ROAD, INTO RIDGE VI AN DRIVE, RIGHT INTO RIDGE VIEW ROAD, RIG NK ON BELLAIR ROAD, AND PROCEED ALONG IDLES ROAD, LEFT INTO AN ON-RAMP TO THE ' ND NORTH INTO OLD DUTCH ROAD, RIGHT INTO	HT INTO BOOTH ROAD, LEFT INTO BELLAIR BELLAIR ROAD, RIGHT INTO JAN SMUTS WESTERN FREEWAY (N3), EASTBOUND,
		REET, RIGHT INTO VICTORIA STREET TO	A ROAD SOUTH, INTO BEREA ROAD, INTO WES THE END POINT ON VICTORIA STREET OPPOS	
	FROM PICK UP CANONGATE RO RIGHT INTO JAN	POINT ON VICTORIA STREET, RIGHT INTO DAD INTO THE WESTERN FREEWAY (N3), '	F: RANK NO: 70 (DUNBAR ROAD) CATO MANOR: OQUEEN STREET, RIGHT INTO RUSSEL STREE WESTBOUND, LEFT INTO AN OFF-RAMP TO BR IOAD, RIGHT INTO WIGGINS ROAD, LEFT INTO I	T, LEFT INTO LEOPOLD STREET, INTO ICKFIELD ROAD, LEFT INTO BRICKFIELD,
		EET, RIGHT INTO MOORE ROAD, LEFT INT ANONGATE SOUTH TAXI RANKJ AND RETU	FO WARWICK AVENUE, [ALONG WARWICK AVE JRN AS PER 4.2	NUE, LEFT INTO CANONGATE ROAD AND
	AN OFF-RAMP T RIDGE VIEW RC	O BRICKFIELD ROAD, RIGHT INTO JAN SM DAD, LEFT INTO SUNDERLAND ROAD, LEF	E ROAD, INTO WESTERN FREEWAY N3, WEST MUTS HIGHWAY, LEFT INTO BELLAIR ROAD PR T INTO UMKUBAAN DRIVE, RETURN ALONG UM PROCEED TO RANK NO: 70 ON DUNBAR ROAD	OCEED LEFT INTO BOOTH ROAD, LEFT INTO IKUBAAN DRIVE, RIGHT INTO RIDGE VIEW
12.4	21004R21004R0	0049190 - DURBAN METRO TO DURBAN M	ETRO	
12.5	INTO THE N3, W ROAD (M21), IN	S WAY TAXI RANK, RIGHT INTO FIELD STF /ESTBOUND, ALONG THE N3, INTO THE ON TO INANDA HIGHWAY AND CONTINUE AS I	PER ANY OF THE ABOVE ROUTES.	OPOLD STREET, INTO CANNONGATE ROAD, D INANDA ROAD OFF RAMP, LEFT INTO INANDA
12.5		10047779 - PUTNEY PLACE (ENSIMBINI) TO TNEY PLACE) TO DURBAN (VICTORIA STRE		
	FROM THE STAL INTO BOROUGH INTO BRICKFIEL INTO AN OFF-RA	RTING POINT AT THE INTERSECTION OF N I ROAD, LEFT INTO DUNBAR ROAD, RIGHT .D ROAD, LEFT INTO RANDLES ROAD, LEF AMP TO BEREA ROAD NORTH, RIGHT INTO NTO FIELD STREET, LEFT INTO QUEENS S	UBIAN AVENUE AND PUTNEY PLACE/STAFFOI INTO WIGGINS ROAD, LEFT INTO BELLAIR RO TINTO AN ON-RAMP TO THE WESTERN FREE D BOTANIC GARDENS ROAD, LEFT INTO BERE/	
	ALTERNATIVE			
	RIGHT INTO BO BEREA ROAD IN LEFT INTO CAN INTO QUEEN ST JOURNEY - FRC NUBIAN AVENU RIGHT INTO WIG BEREA ROAD N	ROUGH ROAD, RIGHT INTO DUNBAR ROAL ITO WEST STREET OR INTO GALE STREE' ONGATE ROAD AND PROCEED TO CANON 'REET, RIGHT INTO VICTORIA STREET TO MM ENSIMBINI (PUTNEY PLACE) TO DURBA E AND PUTNEY PLACE/STAFFORD CRESC GGINS ROAD, LEFT INTO AN ON-RAMP TO	NUBIAN AVENUE AND PUTNEY PLACE/STAFFO D, LEFT INTO BOOTH ROAD, INTO FRANCOIS R T, RIGHT INTO MOORE ROAD, LEFT INTO WAR IGATE SOUTH TAXI RANK} OR RIGHT INTO WE THE END POINT ON VICTORIA STREET OPPOS NI (CANONGATE SOUTH TAXI RANK/FROM THE ENT, ALONG NUBIAN AVENUE, LEFT INTO BO THE WESTERN FREEWAY(N3), EASTBOUND, A TO MARKET ROAD, RIGHT INTO LEOPOLD STRI RANK.	OAD, LEFT INTO UMBILO ROAD (RIGHT INTO MICK AVENUE (ALONG WARWICK AVENUE, ST STREET) LEFT INTO FIELD STREET, LEFT SITE SOLDIER'S WAY BUS RANK. INWARD E STARTING POINT AT THE INTERSECTION OF ROUGH ROAD, LEFT INTO AN OFF-RAMP TO
	RESTRICTED FR	ROM PICKING UP ALONG BEREA ROAD SC	OUTH AND WEST STREET.	
	RETURN			
	WESTBOUND LE ROAD, RIGHT IN END POINT AT T RETURN JOURN	EFT INTO AN OFF-RAMP TO BRICKFIELD R ITO WIGGINS ROAD, LEFT INTO DUNBAR F HE INTERSECTION OF NUBIAN AVENUE A IEY - FROM VICTORIA STREET TAXI STOP		TO JAN SMUTS HIGHWAY, LEFT INTO BELLAIR TO NUBIAN AVENUE AND PROCEED TO THE
12.6		78 - CATO MANOR TO ALBERT LUTHULI H		
	CRESCENT, LEF ZWELABASHA F UMKHUMBANE MNGOMEZULU, ROAD, RIGHT T CRESCENT, RIG	TT O REDMOR ROAD, RIGHT TO BOWOOL ROAD AND RETURN ON ZWELABASHA RO/ DRIVE AND RETURN ON UMKHUBANE DRI LEFT TO RIDGEVIEW ROAD, LEFT TO BOT O SUNDERLAND ROAD, RIGHT TO BRAMC SHT TO GRANBY PLACE, RETURN ON THE	SUNDERLAND ROAD, RIGHT TO HOPEWELL RCD D CRESCENT, LEFT TO UPHILL ROAD, LEFT TO AD, RIGHT TO UMKHUMBANE DRIVE, RIGHT TO IVE, LEFT TO RIDGEVIEW ROAD, RIGHT TO RUS HII DLADLA ROAD, RETURN ON THE CIRCLE O OTE ROAD, RIGHT TO SUNDERLAND ROAD, LE CIRCLE OF GRANBY CRESCENT, LEFT TO BOV INR ROAD, LEFT TO NIGELA ROAD TO ALBERT I	UMKHUMBANE DRIVE, RIGHT TO TUTU MNGADI CIRCLE, RIGHT TO SSEL MNGOMEZULU AND RETURN ON RUSSEL F BOTHI DLADLA ROAD, LEFT TO RIDGEVIEW :FT TO AUM ROAD, RIGHT TO BOWOOD WOOD ROAD, LEFT TO AUM ROAD, LEFT TO
12.7		27 - CATO MANOR TO PINETOWN		
		RIGHT TO JOSIAH GUMEDE, SET DOWN P	T TO WIGGENS ROAD, LEFT TO BELLAIR ROAD ASSENGERS, LEFT TO MOODIE STREET, RIGH	
			ET, LEFT TO CHAPEL STREET, RIGHT TO CROM E, LEFT TO DUNBAR ROAD AND PROCEED TO I	

		<b>transport</b> Department: Transport Province of KwaZulu-Natal		GAZETTE LGKZNG39-2020-JAN REGION: ALL	
1)	Application Nun	nber: APP0120471	2)	Gazette Number: LGKZNG39-2020-JAN	
3)	Applicant: TP M ID NO. 72080205	NGOMEZULU	4)	Applicant Address: P O BOX 175 MKUZE KWAZULU-NATAL 3965	
5)	Existing Licence ID NO. NOT APF	Holder: NOT APPLICABLE	6)	Existing Licence Holder Address: NOT APPLICABLE	
7)	Type of applicat	ion: NEW OPERATING LICENCE	8)	Operating Licence Number: NOTAVAILABLE	
ý 9)	Vehicle Type: M	INIBUS	10)	1 X 15 (SEATED) + 0 (STANDING)	
11)	Region: UMKHA	NYAKUDE			
12.1	FROM MKUZE TA	)129551 - MKUZE TO ULUNDI AXI RANK TO ULUNDI TURN LEFT TO KLEBE RC R66 TO ULUNDI, PICK AND DROP AND RETURI		EAGLE AVE, TURN RIGHT TO KINGFISHER CROSS N2 TO R618 TE.	3
12.2	2100DX11008Z10	0129553 - MKUZE TO HLABISA			
		N RIGHT TO P450 TURN LEFT TO P470 TURN L		IGHT TO EAGLE AVE TURN RIGHT TO KINGFISHER ROAD TUR RIGHT TO HLABISA TAXI RANK PICK AND DROP AND RETURN	
12.3	2100DX11008Z10	0140246 - NDUMO TO JOHANNESBURG			
	NKONKONI, TUR BETHAL,TRICHA LEFT TO R21 TO TURN LEFT RISS	IN RIGHT TO N2 PONGOLA, PIET EMELO TURN RD, KINROSE DEVON SPRINGS, TURN RIGHT F BOKSBURG TURN RIGHT TO R29, OR N17 TO (	RIGHT TO R23, TURN R51, PAUL KRUGER H GERMANY TAXI RANK CITY AND RETURN,O	P443, TURN BHAMBANANA, TURN RIGHT P522 TO JOZINI RIGHT TO R23, TURN LEFT TO MURRAY STREET, R29 TO OOFWEG, TURN LEFT TO VOORTREKKER TO BENONI RANK, T , TURN TO LEFT PLANTATION STREET M2 TO JOHANNESBUR R TURN TO JOE SLOVO TURN LEFT TO WOLMARANE TURN LI	G,
12.4		0140236 - MKUZE TO GERMISTON			
	FROM MKUZE TAXI RANK, TURN LEFT KLEBE ROAD, TURN RIGHT EAGLE AVE, TURN RIGHT KINGFISHER, TURN RIGHT STRAIGHT TO PONGOLA, PIET RETIEF, ERMELO TURN RIGHT R23, TURN LEFT MURRAY STREET R29 TO BETHAL, TRICHARD, KINROSS, LEANDRA R51 PAUL KRUGER, HOUFWEG TURN LEFT TO VOORTREKKER, TO BENONI RANK TURN LEFT TO R21, OR R17 TO GERMISTON TAXI RANK AND RETURN ON THE SAME.				
12.5	FROM MKUZE TA			T TO EAGLE AVE TURN RIGHT TO KINGFISHER TURN RIGHT T PICK AND DROP AND RETURN TO THE SAME ROUTE.	0 N2
12.6	2100DX21004R1	0140243 - MKUZE TO DURBAN			
		AXI RANK TURN RIGHT EAGLE ROAD, TURN LE TONGAAT, VERULAM, MOUNT EDGECOMBE, A'		O EMPANGENI, MTHUNZINI, GINGINDLOVU, STANGER, UMHLAND RETURN	۹LI,
12.7	2100DX2100DX0	0050601 - MKUZE TO MBAZWANE			
	FROM MKUZE TA		IGHT P444 TURN RIG	HT TO P444 TO MBAZWANE AND RETURN BACK PICK AND DR	OP
12.8	2100DX2100DX0	0140224 - MKUZE TO BIVA			
		AXI RANK TO BIVA TURN LEFT KLEBE ROAD TU N P449 TURN LEFT D9 TURN RIGHT D21 STRAIG		E TURN RIGHT KINGFISHER TURN RIGHT N2 TURN RIGHT P52 DROP AND RETURN ON THE SAME ROUTE	.2
12.9	2100DX2100DX0 FROM MKUZE T	0140225 - MKUZE TO GOLELA	), TURN RIGHT TO EA	GLE TURN AVE, TURN RIGHT TO KINGFISHER, TURN RIGHT N	2,
12.10		0140227 - MKUZE TO MABUYAKHULU			
		AXI RANK, TURN LEFT KLEBE ROAD, TURN RIG ABUYAKHULU AND RETURN ON THE SAME RO		, RIGHT KINGFISHER TURN RIGHT, N2 TURN RIGHT P522, TUR	:N
12.11				RIGHT EAGLE AVE, TURN LEFT KINGFISHER TO P2-8, TURN F PICK AND DROP AND RETURN ON THE SAME ROUTE.	IGHT
12.12	FROM MKUZE TA	0140230 - MKUZE TO EBUHLENI AXI RANK TO EBUHLENI TURN LEFT KLEBE RO. IT TOD240 TURN RIGHT D1812 PICK AND DROF		LEAVE TURN RIGHT KINGFISHER CROSS N2 TO R618 TURN LE IE SAME ROUTE.	EFT
12.13	FROM MKUZE TA	0140232 - MKUZE TO MANABA AXI RANK, TURN LEFT KLEBE ROAD, TURN RIG LEFT D1882, PICK AND DROP AND RETURN ON		I LEFT KINGFISHER, TURN LEFT P2-8 TURN TO P236, TURN RI	GHT
12.14	2100DX2100DX0	0140233 - MKUZE TO EMKHONJENI			
		AXI RANK TO EMKHONJENI, TURN LEFT KLEBE RN RIGHT P449, 7KM PICK AND DROP AND RET		EAGLE AVE, TURN RIGHT KINGFISHER, TURN RIGHT N2, TURN ROUTE.	1
12.15		0140234 - MKUZE TO EKUKHANYENI			
	LEFT P443 TO B	HAMBANANA, TURN RIGHT P443D1842, PICK AN			:N
12.16	2100DX2100DX0	FROM MKUZE TAXI RANK, TURN LEFT KLEBE ROAD, TURN RIGHT EAGLE AVE, TURN RIGHT KINGFISHER, TURN RIGHT N2 TURN RIGHT P522, TURN LEFT P443 TO BHAMBANANA, TURN RIGHT P443D1842, PICK AND DROP AND RETURN ON THE SAME ROUTE. 2100DX2100DX00140237 - MKUZE TO NQUTSHINI			

2		transport Department:			
		Transport	LGKZNG39-2020-JAN		
	Augusture State	Province of KwaZulu-Natal	REGION: ALL		
12.17	FROM MKUZE TA	0140242 - MKUZE TO EKUHLEHLENI XI RANK TO EKUHLEHLENI MKUZE N2, TUI ( AND DROP OFF ON THE SAME ROUTES.	RN RIGHT P522, BHAMBANANA TURN P443 TO D1841 TURN LEFT TO D1911, EKUHLEHLENI		
12.18	FROM MKUZE TA		ROAD TURN RIGHT EAGLE AVE TURN RIGHT KINGFISHER TURN LEFT N2 TURN RIGHT R102 NDENI TO STANGER TAXI RANK AND RETURN ON THE SAME ROUTE.		
12.19	FROM MKUZE TA	2100DX2100M110140238 - MKUZE TO VRYHEID FROM MKUZE TAXI RANK, TURN LEFT KLEBE ROAD, TURN EAGLE AVE, TURN RIGHT N2, TURN LEFT R69, TURN LEFT R66,TURN RIGHT TO TAXI RANK AND RETURN ON THE SAME ROUTE.			
12.20	2100DX2206YH10	0129557 - MKUZE TO MANGQUNGUBEZANA			
		AXI RANK TO MANGQUNGUBEZANA TURN L PICK AND DROP AND RETURN TO THE SAM	LEFT KLEBE ROAD EAGLE AVE TURN LEFT TO KINGFISHER ROAD TURN LEFT TO P/8 TURN //E ROUTE.		
12.21	FROM MKUZE TA RIGHT BETHAL F VANDEEJJL, TUF KLEBE ROAD, TU	R545 TURN LEFT N4 TURN RIGHT N1 TURN RN RIGHT TO THABAZIMBI TAXI RANK AND	DAD, TURN RIGHT EAGLE AVE, TURN RIGHT KINGFISHER, TURN RIGHT N2. JOIN N17 TURN LEFT N4 TURNRIGHT R511 TURN R510 TURN RIGHT ELAND STREET, TURN LEFT TO RETURN ON THE SAME ROUTE FROM MKUZE TAXI TO PRETORIA TAXI RANK, TURN LEFT FISHER, TURN RIGHT N2 JOIN N17 R545, TURN LEFT N4 JOIN M2 TURN RIGHT VENDEN K AND RETURN ON THE SAME ROUTE.		
12.22	FROM MKUZE TA		E ROAD TURN RIGHT TO EAGLE AVE TURN RIGHT TO KINGFISHER ROAD TURN RIGHT TO ROP AND RETURN TO THE SAE ROUTE.		
12.23	N2 TURN RIGHT TO P522 TURN RIGHT TO P449 PICK AND DROP AND RETURN TO THE SAE ROUTE. 2100DX61009S10140245 - MKUZE RURAL TO KLERKSDORP FROM APPRPOVED TAXI RANK IN MKUZE, TURN LEFT KLEBE ROAD, TURN RIGHT EAGLE ROAD, TO RIGHT TO KINGFISHER, TURN RIGHT N2, STRAIGHT TO PONGOLO, PIET-RETIEF, ERMELO TURN RIGHT TO R23, TURN LEFT TO R21, TURN RIGHT TO R11, TURN LEFT TO MURRAY STREET, R29 TO BETHAL, TURN LEFT TO R29, TRIOCHARD, KINROSE ALENDRA TURN LEFT TO R50, TURN RIGHT TO N17, TURN LEFT TO N3, TURN LEFT TO N12, TURN LEFT TO ANDERSON.				
12.24	FROM MKUZE TA	0129538 - MKUZE TO NONGOMA AXI RANK TO NONGOMA TURN LEFT TO KLI ) R66 TO NONGOMA PICK AND DROP AND F	EBE ROAD TURN RIGHT TO EAGLE AVE TURN RIGHT TO KINGFISHER ROAD CROSS N2 R618 RETURN TO THE SAME ROUTE.		
12.25	FROM APPROVE STREET R29, BE		N LEFT KLEBE ROAD, TURN EAGLE ROAD, TURN RIGHT TO R11, TURN LEFT TO MURRAY ON, SPRING N17 TURN LEFT TO N3, TURN LEFT TO N12 CARLTONVILLE, POTCHEFSTROOM		
12.26	22077Z1205GJ10	054689 - MKHUZE TO CARLTONVILLE			
			E ROAD TO RIGHT TO KINGFISH ROADTURN RIGHT N2 STRAIGHT TO PONGOLA, PIET		
12.27		054691 - MKUZE TO JOHANNESBURG	KINGFISHER TURN RIGHT TO R23 TURN LEFT TO R21.		
	PONGOLA, PIET TRIOCHARD KIN R29 TURN LEFT DIVILLERS TO P/	RETIEF, EMELO TURN RIGHT R23 TURN LE ROS ALENDRA, AND SPRINGS N17 TURN R TO VOORTREKKER STRAIGHT TO BENONI	ROAD TURN RIGHT EAGLE ROAD TURN RIGHT TO KINGFISHER TURN TO N2 STRAIGHT TO FT R21 TURN RIGHT R11 TURN LEFT MURRAY STREET R29 TO BETHAL, TURN LEFT R29 IGHT VYFDELAAN R29, TURN RIGHT R51 PAUL KRUGER HOOFWEG TURN, LEFT TO BENONI TAXI RANK TURN, TO PIANTATION STREET M2, TURN LEFT TO RISSIK TURN RIGHT FT JEOXLOVO, TURN LEFT TO WOLMARNE AND TURN LEFT HARRISION TO DEVILLERS TO		
12.28			RIGHT P236, TURN RIGHT P444 TO MSELENI D 1885 AND RETURN BACK PICK AND DROP ON		
12.29	22077Z22077Z00	050622 - MKUZE TO KWAJOBE			
			N RIGHT P444 TURN RIGHT D820 TO KWAJOBE AND RETURN BACK AND DROP.		
12.30		050646 - MKUZE TO GUNJINI			
12.31		AXI RANK TO GUJINI MKUZE P2-8 TURN RIG 050649 - MKUZE TO MHLEKAZI	HT P236 TURN RIGHT A1138 GUJINI AND RETURN PICK AND DROP ON THE SAME ROUTES		
12.31					
12.32		AXI RANK TO MHLEKAZI MKUZE P-2-8 TURN 050651 - MKUZE TO VELAKUKHANYA	I LEFT D1887 TO MHLEKAZI AND RETURN BACK TO THE SAME ROUTES PICK AND DROP		
	FROM MKUZE TA		JRN LEFT D 464 TURN RIGHT P2-8 TURN LEFT A1160 TURN RIGHT A1153 TO ME ROUTES.		
12.33	22077Z22077Z00	050652 - MKUZE TO TSHANENI			
	FROM MKUZE TA	AXI RANK TO TSHANENI P2-8 TURN LEFT A	1158 TSHANENI RETURN BACK PICK AND DROP ON THE SAME ROUTES.		
12.34	FROM MKUZE TA	050653 - MKUZE TO MAVELA AXI RANK TO MAVELA STORE P2-8 TURN R	IGHT P 236 TURN LEFT D1823 TO MAVEL AAND RETURN BACK PICK AND DROP ON THE		
12.35	SAME ROUTES. 22077Z22077Z00	050656 - MKUZE TO PONGOLA			
. 2.00			GOLA TOWN AND RETURN BACK PICK ON THE SAME ROUTES.		
12.36	22077Z22077Z00	050658 - FROM MKUZE TAXI RANK TO KWA	SIKHEMELE MKUZE N2 TURN RIGHT P522 TURN RIGHT P449 LEFT D9 TURN D1834 AND GO		
12.37		WASIKHEMELELE AND TURN PICK AND DRO 050662 - MKUZE TO EKUHLEHLENI	OP TO MKUZE TAXI RANK SAME ROUTES.		
.2.51					
		AXI RANK TO EKUHLEHLENI MKUZE N2 TUF LINIC AND PICK AND DROP ON THE SAME	RN RIGHT P522 BHAMBANANA TURN LEFT P443 TO D 1841 TURN LEFT TO D1911 ROUTES.		

## **CONTINUES ON PAGE 130 - PART 2**

This gazette is also available free online at www.gpwonline.co.za



KwaZulu-Natal Province KwaZulu-Natal Provinsie

ISIFUNDAZWE SAKWAZULU-NATALI

## Provincial Gazette • Provinsiale Koerant • Igazethi Yesifundazwe


(Registered at the post office as a newspaper) • (As 'n nuusblad by die poskantoor geregistreer) (Irejistiwee njengephephandaba eposihhovisi)

## PIETERMARITZBURG

Vol. 14

6 FEBRUARY 2020 6 FEBRUARIE 2020 6 KUNHLOLANJA 2020 No. 2163

PART2 OF 2



		<b>transport</b> Department: Transport Province of KwaZulu-Natal	GAZETTE LGKZNG39-2020-JAN REGION: ALL		
2.38	22077Z22077Z00	050663 - MKUZE TO MANYISENI			
		O MANYISENI CLINIC MKUZE N2 TURN RIGH PICK AND DROP	IT BHAMBANANA TURN LEFT P443 TO D1841 TO MANYISENI CLINIC AND RETURN TO THE		
2.39		050666 - MKUZE TO NDUMO			
		AXI RANK TO NDUMO TOWN MKUZE N2 RIG OUTES PICK AND DROP.	HT P522 BHAMBANANA TURN RIGHT P443 TURN LRFT P435 TO NDUMO AND RETURN BACK		
2.40	22077Z22077Z00050667 - MKUZE TO HLUHLUWE				
	FROM MKUZE TA ROUTES.	AXI RANK TO HLUHLUWE MKUZE N2 TURN	LEFT TO HLUHLUWE AND RETURN PICK AND DROP TO MKUZE TAXI RANK AND SAME		
2.41			NK EAGLE TO N2 TURN R102 TO MTUBATUBA AND RETURN PICK AND DROP TO MKUZE TAXI		
2.42	22077Z22077Z00	050669 - MKUZE TO EMPANGENI			
		AXI RANK TO EMPANGENI MKUZE TAXI RAN 7 TO MKUZE TAXI RANK AND SAME ROUTES	IK EAGLE TO N2 R34 EMPANGENI STATION AND EMPANGENI TO NKWALINI P393 RETURN		
2.43	22077Z22077Z00	050670 - MKUZE TO KWANGWANASE			
	FROM MKUZE TA		URN RIGHT P522 BHAMBANANA TURN RIGHT TO KWANGWANASE AND RETURN BACK PICK		
2.44	22077Z22077Z00	050671 - MKUZE TO JOZINI			
	FROM MKUZE T		HT P236 TURN LEFT P449 TURN LEFT P522 TO JOZINI TOWN RETURN BACK PICK AND DROF		
2.45	22077Z22079O0	0050664 - MKUZE TO INGWAVUMA			
		AME ROUTES .MKUZE TO INGWAVUMA MK	I RIGHT P522 BHAMANANA TURN LEFT P443 TO INGWAVUMA AND RETURN BACK PICK AND UZE N2 RIGHT P5232 TURN LEFT D850 P443 TO INGWAVUMA AND RETURN PICK AND DROP		
2.46	22077Z22079O00	0050665 - MKUZE TO INGWAVUMA			
	FROM MKUZE TA DROP ON THE S		I RIGHT P522 TURN LEFT D 850 TURN LEFT D1837 TO INGWAVUMA AND RETURN PICK AND		
2.47	KZPRERC276224	40 - JOZINI TO MBAZWANA			
	FROM JOZINI TA SAME ROUTE.	XI RANK TO MBAZWANA TURN RIGHT INTO	P444, TURN RIGHT INTO P444 TO MBAZWANA AND RETURN, PICK AND DROP USING THE		
2.48	KZPRERC27622	89 - JOZINI TO MSELENI			
	FROM JOZINI TA ROUTE.	XI RANK TO MSELENI TURN RIGHT INTO P4	144 TO MSELENI D1885 PICK AND DROP AND RETURN, PICK AND DROP USING THE SAME		
2.49	KZPRERC27623	38 - JOZINI TO KWAJOBE			
	FROM JOZINI TA OFF USING THE		2444 TURN RIGHT INTO D820 TO KWAJOBE PICK AND DROP AND RETURN BACK AND DROP		
2.50	KZPRERC27623	87 - JOZINI TO GUJINI			
2.51		XXI RANK TO GUJINI TURN RIGHT INTO A113 36 - JOZINI TO MHLEKAZI	38 GUJINI PICK AND DROP AND RETURN USING THE SAME ROUTE.		
2.01			LEFT INTO D1887 TO MHLEKAZI AND RETURN ON THE SAME ROUTE PICK AND DROP.		
2.52		85 - JOZINI TO VELAKUKHANYA			
		XI RANK TO VELAKUKHANYA MKUZE N2 TU FO A1153 TO VELAKUKHANYA AND RETURN	JRN LEFT INTO D464 TURN LEFT INTO D464 TURN RIGHT INTO P2-8 TURN LEFT INTO A1160 I PICK AND DROP ON THE SAME ROUTE.		
2.53		34 - JOZINI TO TSHANENI			
	FROM JOZINI TA	XI RANK TO TSHANENI P2-8 TURN RIGHT II	NTO P236 TURN LEFT INTO D1823 TO MAVELA PICK AND DROP AND RETURN USING THE		
2.54		83 - JOZINI TO MAVELA			
	FROM JOZINI TA		GHT INTO P236 TURN LEFT INTO K1823 TO MAVELA PICK AND DROP AND RETURN PICK AND		
2.55		32 - JOZINI TO PONGOLA			
		XI RANK TO PONGOLA TURN LEFT FROM T THE SAME ROUTE.	AXI RANK STRAIGHT AND TURN RIGHT INTO N2 TO PONGOLA TOWN PICK AND DROP AND		
2.56		81 - JOZINI TO KWASIKHEMELELE			
		XI RANK TO KWASIKHEMELELE JOZINI N2 <sup>-</sup> ELE PICK AND DROP AND RETURN USING T	TURN RIGHT P522 TURN RIGHT INTO P449 LEFT D9 TURN D1834 AND GO STRAIGHT TO HE SAME ROUTE.		
		30 - JOZINI TO EKUHLEHLENI			

<b>*</b>		transport	GAZETTE
R	ADDURATE SAME	Transport Province of KwaZulu-Natal	REGION: ALL
12.58	KZPRERC27627	79 - JOZINI TO MANYISENI	
		XI RANK TO MANYISENI CLINIC JOZINI N RETURN USING THE SAME ROUTE.	2 TURN RIGHT AT BHAMBANANA TURN LEFT INTO P443 TO D1841 TO MANYISENI CLINIC PICK
12.59	_	28 - JOZINI TO INGWAVUMA	
		XI RANK TO INGWAVUMA JOZINI N2 TUF SING THE SAME ROUTE.	N RIGHT INTO P522 BHAMBANANA TURN LEFT INTO P443 TO INGWAVUMA PICK AND DROP
	JOZINI TO INGW	AVUMA (ALTERNATIVE)	
		XI RANK TURN RIGHT INTO P522 TURN I JRN USING THE SAME ROUTE.	RIGHT INTO P522 TURN LEFT INTO D850 TURN LEFT INTO D1837 TO INGWAVUMA PICK AND
12.60		77 - JOZINI TO NDUMO	
		XI RANK TURN RIGHT INTO P522 BHAME ASSENGERS ON THE SAME ROUTE.	ANANA TURN RIGHT INTO P443 TURN LEFT INTO P435 UP TO NDUMO PICK AND DROP AND
12.61		26 - JOZINI TO HLUHLUWE	
		XI RANK TURN LEFT SRAIGHT WITH JOZ SING THE SAME ROUTE.	INI ROAD AND ON N2 TURN LEFT STRAIGHT TO HLUHLUWE TAXI RANK AND RETURN WITH
12.62		75 - JOZINI TO MTUBATUBA	
	FROM JOZINI TO USING THE SAM		TURN LEFT ON N2 TURN LEFT INTO R102 TO MTUBATUBA AND RETURN WITH PASSENGER
12.63	KZPRERC276302	24 - JOZINI TO EMPANGENI	
	P475 STRAIGHT		ET INTO N2 STRAIGHT PASS HLUHLUWE, MTUBATUBA STRAIGHT THEN TURN RIGHT INTO TURN RIGHT INTO TANNER ROAD UP TO B-RANK TAXI RANK AND RETURN WITH
12.64	KZPRERC276307	73 - JOZINI TO MKHUZE	
	FROM JOZINI TA USING THE SAM		KINGFISH LEFT INTO KLEBE UP TO MKHUZE TAXI RANK AND RETURN WITH PASSENGERS
12.65	KZPRERC276312	22 - JOZINI TO KWANGWANASE	
		XI RANK TURN RIGHT INTO P522 IN T-JU SING THE SAME ROUTE.	CTION TURN RIGHT INTO P443 STRAIGHT TO KWANGWANASE TAXI RANK AND RETURN WITH
12.66	KZPRERC27631	1 - JOZINI TO CALTONVILLE	
	N17 TURN RIGH		IGHT INTO N2 STRAIGHT PASS PONGOLA STRAIGHT PASS PIET RITIEF PASS ERMELO JOIN 29 STRAIGHT PASS KLERSDORP THEN TURN RIGHT INTO R23 UP TO CARLTONVILLE AND
12.67	KZPRERC276322	20 - JOZINI TO JOHANNESBURG	
	MURRAY STREE VOORTREKKER N3 STRAIGHT, T	T R29 TO BETHAL, TRICHARD, KINROSE TO BENONI RANK, TURN LEFT TO R21 T URN RIGHT INTO M2, TURN LEFT INTO R	GHT INTO N2 STRAIGHT INTO PONGOLA, PIET RETIEF TURN RIGHT TO R23, TURN LEFT TO DEVON SPRINGS, TURN RIGHT R51, PAUL KRUGER HOOFWEG, TURN LEFT TO D BOKSBURG TURN RIGHT TO R29, OR ERMELO JOIN N17 STRAIGHT THEN TURN RIGHT INTO ISSIK AND THEN TURN RIGHT DEVILLIERS TO PARK CITY AND RETURN OR TURN TO JOE ISON TURN LEFT DEVILLIERS TO PARK CITY AND RETURN WITH PASSENGERS.
		NNESBURG (ALTERNATIVE)	
	THEN TURN RIG VYFDELAAN R29 RANK TURN TO	HT R11, TURN LEFT TO MURRAY STREE , TURN RIGHT R51PAUL KRUGER HOOF PIANTATION STREET M2, TURN LEFT TC EFT TO WOLMARNE AND TURN LEFT HA	GHT INTO N2 STRAIGHT INTO PONGOLA, PIET RETIEF TURN RIGHT TO R23, TURN LEFT R21 T R29 TO BETHAL, TRICHARD, KINROSE ALENDRA AND SPRINGS N17 TURN RIGHT WEG TURN LEFT TO BENONI R29 TURN LEFT TO VOORTREKKER STRAIGHT TO BENONI TAXI RISSIK TURN RIGHT DEVILLIES TO PARK CITY IN JOHANNESBURG OR TURN LEFT JOE RRISSION TO DE VILLIES TO PARK CITY IN JOHANNESBURG AND RETURN WITH PASSENGERS
12.68		69 - JOZINI TO ULUNDI	
			FT INTO N2 THEN TURN RIGHT INTO R618, TURN RIGHT INTO R66 STRAIGHT AND TURN RIGHT DROP OFF AND RETURN WITH PASSENGERS USING THE SAME ROUTE.
12.69		18 - JOZINI TO NONGOMA	
		XI RANK TURN LEFT INTO P522, TURN L RETURN WITH PASSENGERS USING THI	EFT ON N2 THEN TURN RIGHT INTO R618, TURN RIGHT INTO R66 UP TO NONGOMA TAXI RANK E SAME ROUTE.
12.70	KZPRERC276336	67 - JOZINI TO HLABISA	
		XI RANK TURN LEFT INTO P522, TURN L ASSENGERS USING THE SAME ROUTE.	EFT INTO N2 THEN TURN RIGHT INTO P450 UP TO HLABISA TAXI RANK DROP OFF AND
12.71		6 - JOZINI TO GOLELA	
		XI RANK TURN LEFT INTO P522, TURN R THE SAME ROUTE.	IGHT INTO N2 AND TURN RIGHT INTO NO NAME ROAD GRAVELL ROAD UP TO GOLELA AND
12.72		5 - JOZINI TO STANGER	
			IGHT INTO N2 STRAIGHT THEN TURN LEFT INTO NO NAME ROAD AND TURN LEFT INTO TH PASSENGERS USING THE SAME ROUTE.
12.73		4 - JOZINI TO MABIBI	TH AGENGERG GIRG THE GAWE ROUTE.
		XI RANK TURN RIGHT INTO P532, TURN THE SAME ROUTE.	RIGHT INTO P449 AND TURN LEFT INTO D9, TURN RIGHT INTO 1850 UP TO MABIBI AND

12.90

12.91

12.92

KZPRERC2764347 - JOZINI TO BHAMBANANI

KZPRERC2764396 - JOZINI TO JOZINI MALL

KZPRERC2764445 - JOZINI TO MBOZA

		transport Department: Transport Province of KwaZulu-Natal	GAZETTE LGKZNG39-2020-JAN REGION: ALL
12.74		63 - JOZINI TO EBUHLENI	
12.74			EFT INTO N2 THEN TURN LEFT INTO R618, TURN LEFT INTO D180, TURN RIGHT INTO D240,
12.75	TURN RIGHT D1		AND RETURN USING THE SAME ROUTE.
12.75	FROM JOZINI TA		RAIGHT UP TO T-JUNCTION THEN TURN LEFT INTO P443, TURN RIGHT INTO P1842 UP TO SENGERS USING THE SAME ROUTE.
12.76	KZPRERC27636	61 - JOZINI TO MANGQUNGUBEZANA	
			LEFT INTO N2 THEN TURN LEFT INTO KING FISH, TURN RIGHT INTO P2/8 AND THEN TURN LEFT OP AND RETURN USING THE SAME ROUTE WITH PASSENGERS.
12.77	KZPRERC27637	10 - JOZINI TO BIVA KLEBE	
		AXI RANK TURN RIGHT INTO P522, TURN DROP AND RETURN USING THE SAME F	I RIGHT INTO P449 THEN TURN LEFT INTO D9, TURN RIGHT INTO D21 AND GO STRAIGHT UP TO ROUTE.
12.78	KZPRERC27637	59 - JOZINI TO MANABA	
	FROM JOZINI TA UP TO MANABA	XI RANK TURN RIGHT INTO P522 TURN	RIGHT INTO P449 THEN TURN LEFT INTO D9, TURN RIGHT INTO D1850 TURN RIGHT INTO D1882 I'HE SAME ROUTE AND RETURN WITH PASSENGERS.
12.79	KZPRERC27638	08 - JOZINI TO MKHONJENI	
		AXI RANK TURN RIGHT INTO P522, TURN ACK WITH PASSENGERS.	I RIGHT INTO P449 THEN TURN LEFT INTO D9 STRAIGHT UP TO MKHONJANENI PICK AND DROP
12.80	KZPRERC27638	57 - JOZINI TO GERMISTON	
	BETHAL TRICHA	RD, KINROSS, LEANDRA JOIN R51 PAL	RIGHT INTO N2 PASS PONGOLA, PIET RETIEF, ERMELO JOIN N17 TURN RIGHT INTO R29 PASS IL KRUGER HOUFWEG, TURN LEFT INTO R21 VOORTREKKER PASS BENONI TURN LEFT INTO NG THE SAME ROUTE WITH PASSENGERS.
12.81	KZPRERC27639	06 - JOZINI TO NQUTSHINI	
		XI RANK TURN LEFT INTO P522, TURN PICK AND DROP AND RETURN USING TI	RIGHT INTO N2 TURN LEFT INTO ZULUNYANA THEN LEFT INTO R22, TURN RIGHT INTO D675 UP HE SAME ROUTE.
12.82	KZPRERC27639	55 - JOZINI TO VRYHEID	
			RIGHT INTO N2, TURN LEFT INTO R69, TURN LEFT INTO R66 THEN TURN RIGHT AT TOTAL ETURN BACK WITH PASSENGERS USING THE SAME ROUTE.
12.83	KZPRERC27640	04 - JOZINI TO DURBAN	
	EMPANGENI, MI		LEFT INTO N2 PASS MKHUZE, HLUHLUWE, MTUBATUBA, RICHARDS BAY TURN RIGHT TO IHLALI, SHAKASKRAAL, TONGAAT, VERULAM, MOUNT EDGECOMBE, AVOCA TO DURBAN AND
12.84	KZPRERC27640	53 - JOZINI TO KLERKDORP	
	LEFT TO R21, TU	JRN RIGHT TO R11, TURN LEFT TO MUP JRN RIGHT TO N17, TURN LEFT N3 TUR	RIGHT INTO N2 STRAIGHT TO PONGOLA, PIET RETIEF, ERMELO TURN RIGHT TO R23, TURN RAY STREET, R29 TO BETHAL TURN LEFT TO R29 TRIOCHARD, KINROSE ALEXANDRA TURN N LEFT TO N12, TURN LEFT TO UNDERSON DROP OFF AND RETURN WITH PASSENGERS USING
12.85	KZPRERC27641	02 - JOZINI TO WELKOM	
	THEN TURN RIG	HT R11, TURN LEFT TO MURRAY STRE	RIGHT INTO N2 STRAIGHT INTO PONGOLA, PIET RETIEF TURN RIGHT TO R23, TURN LEFT R21 ET R29 TO BETHAL, TRICHARD, KINROSS, ALENDRA, DEVON, SPRING N17 TURN LEFT TO N3 DOM TO WELKOM TAXI RANK DROP OFF AND RETURN WITH PASSENGERS USING THE SAME
12.86	KZPRERC27641	51 - JOZINI TO NDONSA	
			RIGHT TO P449 PICK AND DROP AND RETURN USING THE SAME ROUTE PICK AND DROP.
12.87		00 - JOZINI TO MABUYAKHULU	
12.88		AXI RANK TURN RIGHT INTO P522 TURN 49 - JOZINI TO EKUKHANYENI	LEFT TO P443 TO MABUYAKHULU PICK AND DROP AND RETURN ON THE SAME ROUTE.
12.00		XI RANK TURN RIGHT INTO P522, TURN	I LEFT INTO P443 STRAIGHT UP TO BHAMBANANA TURN RIGHT TO D1842 PICK AND DROP AND
12.89	KZPRERC27642	98 - JOZINI TO EMANYISENI	
	FROM JOZINI TA DROP.	AXI RANK TURN RIGHT INTO P522 TURN	LEFT INTO P443 TO D1841 MANYISENI CLINIC AND RETURN WITH THE SAME ROUTE PICK AND
1			

FROM JOZINI TAXI RANK TURN RIGHT INTO P522 STRAIGHT TURN LEFT INTO P443 BHAMBANANI THEN RIGHT INTO D2375 UP TO BHAMBANANI PICK AND DROP AND RETURN WITH PASSENGERS USING THE SAME ROUTE.

FROM JOZINI TAXI RANK TURN RIGHT INTO P522 THEN TURN RIGHT ON THE T-JUNCTION STRAIGHT UP TO JOZINI MALL TAXI RANK PICK AND DROP AND RETURN USING THE SAME ROUTE.

FROM JOZINI TAXI RANK TURN RIGHT INTO P522 TURN RIGHT INTO JOZINI MALL ROAD PASS MALL, TURN LEFT INTO P1834 STRAIGHT PASS MJINDI FARM GO STRAIGHT UP TO MBOZA PICK AND DROP AND RETURN USING THE SAME ROUTE.



## **GAZETTE** LGKZNG39-2020-JAN REGION: ALL

12.93 KZPRERC2764494 - JOZINI TO MSIYANE

FROM JOZINI TAXI RANK TURN RIGHT INTO P522 STRAIGHT THEN TURN LEFT INTO D850 UP TO MSIYANE PICK AND DROP AND RETURN WITH PASSENGERS USING THE SAME ROUTE.

		<b>transport</b> Department: Transport <b>Province of KwaZulu-Natal</b>		GAZETTE LGKZNG39-2020-JAN REGION: ALL
[				
1) 3)	Applicant: AM S ID NO. 65011855		2) 4)	Gazette Number: LGKZNG39-2020-JAN Applicant Address: P.O BOX 1238 MARGATE 4275
5)	Existing Licence ID NO. NOT APP	e Holder: NOT APPLICABLE PLICABLE	6)	Existing Licence Holder Address: NOT APPLICABLE
7)	Type of applicat	tion: NEW OPERATING LICENCE	8)	Operating Licence Number: NOTAVAILABLE
9)	Vehicle Type: M		0, 10)	1 X 15 (SEATED) + 0 (STANDING)
11)	Region: UGU-O		,	
12.1	22067A22067A00 PASSENGERS E		T WITHIN THE PRO	/INCE OF KZN ONLY. NO PICKING UP OR SETTING DOWN OF
12.2	PORT EDWARD GCILIMA AND TO STORE D1095 G LEFT TO D1092	DWARDS MARGATE TAXI RANK PROCEED WITH G RAVEL XOLO SERVICE GRAVEL ROAD PROCEED	A, PORT EDWARD GRAVEL ROAD -PEN ALONG TOWARDS TAXI RANK, TURN I	/ IZINGOLWENI TAR ROAD, TURN RIGHT PENDUKA TOWARDS IDUKA MANZAMHLOPHE GRAVEL ROAD PROCEED PASS JABULANI GDILIMA, KWAMKHIZA STORE - DROP OFF AND PICK UP TURN RIGHT - OKHUSHWINI GRAVEL ROAD - THOKOTHE ROAD - SERVICE
12.3	2206EO2206EZ0	0194263 - GCILIMA TO MARGATE GCILIMA TAXI R/	ANK.	
	D203- BHOKODI TURN LEFT R61	SA, STOP AT MHLABULUNGILE SCHOOL, THANDO	KUHLE STORE/SH	OL PICK UP DROP OFF MQADI STOPPING ZONE, TURN RIGHT AKA STORE DROP OFF AND PICK UP, PROCEED ALONG D203, RIGHT AT ALFORD AVENUE, TURN LEFT IN MARINE DRIVE, TURN
12.4	2206EO2206EZ0	0194265 - 8.GCILIMA ROUTE TO MARGATE.		
	STOPPING ZON PROCEED ALON	E TURN RIGHT D203 BHOKODISA, STOP AT MHLAI	BULUNGILE SCHOO	INI MBAMBI HIGH SCHOOL PICK UP AND DROP OFF, MQADI DL, THANDOKUHLE / SHAKA STORE DROP OFF AND PICK UP, MSGATE TURN OFF, TURN LEFT IN MARINE DRIVE, TURN RIGHT
12.5	2206EV2206EZ0	0055166 - GCILIMA TO MARGATE		
	ZONE, TURN RIG D203, TURN LEF	GHT D203 - BHODISA, STOP AT MHLABULUNGILE S	SCHOOL, THANDOR SGATE TURN OFF, <sup>-</sup>	MBAMBI HIGH SCHOOL PICK UP AND DROP OFF, MQADI STOPPING (UHLE / SHAKA STORE DROP OFF AND PICK UP PROCEED ALONG TURN RIGHT AT ALFORD AVENUE, TURN LEFT IN MARINE DRIVE,
12.6	2206EV2206EZ0	0194264 - MVUTSHINI TO MARGATE.		
	D1091 AT BANG RIGHT INTO FAS DRIVE TURN RI	UNI STORE PICK UP BANGUNI STORE, PROCEED SCADALE ROAD TO RAMSGATE PICK UP AND DRO GHT TO MARGATE TAXI RANK, SAME ROUTE BAC	THEN TURN LEFT I	NKUNTSHANE PICK UP AT MBHELE BUS STOP, TURN RIGHT TO NTO GRAVEL ROAD OATLANDS TOWARDS GAMALAKHE, TURN TURN LEFT WITH R620 TO MARGATE-PROCEED WITH MARINE
12.7	FROM MARGATI SOUTHBROOM, AT GCILIMA PHA	TURN RIGHT INTO BUSHY VALE NO.1 PROCEED ( ATHWA HIGH SCHOOL, TURN ON THE R102MARIN, KE RAMSGATE TURN OFF ON TOLL ROAD, TURN F	ON GRAVEL ROAD A BEACH, PICK ANI	61 TOWARDS RAMSGATE, USE OLD RAMSGATE ROAD - ROAD AT COME OUT AT BUSHY VALE NO.3 D337 - MARINA BEACH, PICK UP D DROP OFF ZONE AT SOUTHBROOM, TURN LEFT ON THE R102 TO AVENUE, TURN LEFT IN R61 MARINE DRIVE TURN RIGHT INTO
12.8	2206EZ22067A0	0055168 - MVUSHINI TO MARGATE		
	GRAVEL ROAD INTO GRAVEL R STOP AT MBHEI	- OATSLANDS - TOWARDS GAMALAKHE, TURN RIC OAD, PICK UP AND DROP OFF AT THE STAR POIN	GHT INTO D1097,TL NTS RANK, MVUTSH	INE DRIVE ,TURN RIGHT INTO FASCADALE ROAD TURN RIGHT INTO IRN LEFT INTO D1091 AT BUNGANI STORE PROCEED STRAIGHT IINI STOP - OFF AND PICK UP, WILTON ROAD - PROCEED LEFT JANE ROAD GRAVEL ,TURN AROUND AT MANKUTSHANE RANK
12.9	2206FG21008S1	0055171 - PORT EDWARD TO PORT SHEPSTONE		
	DRIVE - GOLDEI SEA PROCEED WITH MARINE D MCDONALDS FA INTERSECTION, SHEPSTONE, TU	N MOON, DROP OFF IN MARINE DRIVE - UVONGO MARINE DRIVE R61 TOWARDS SHELLY BEACH, ST RIVE, STOP AND PICK UP IN MARINE DRIVE (OLD RM, STOP AND DROP OFF AT PORT SHEPSTONE TURN LEFT IN BAZELY ROAD, TURN LEFT IN CON JRN LEFT IN RYDER STREET ACROSS NELSON M	BUS STOP UVONG TOP AT ABRIE SPIE DRIVE-IN), PROCE TECHNIKON PROC NRER STREET, TUR	IVE TOWARDS SHELLEY BEACH, MANABA PICK UP ON MARINE O - MARINE DRIVE PICK UP AND DROP OFF AT ST. MICHAEL-ON- S MARINE DRIVE AT PICK UP AND DROP OFF ZONE PROCEED ED WITH MARINE DRIVE-PICK UP AND DROP OFF AT OLD EED WITH THE R61 - TURN RIGHT AT QUARRY ROAD IN RIGHT IN MCARTHUR STREET, TURN RIGHT IN DENNIS O PORT SHEPSTONE TAXI RANK SAME ROUTE BACK.
12.10	2206FG22067A0	0194261 - PORT EDWARD TO PORT SHEPSTONE		
	PICK UP AND DI DROP OFF MAR ALFORD ROAD J STOP, PROCEEI AT ST MICHAEL DONALDS FARM LEFT IN BAZLEY RYDER STREET	ROP OFF AT MUNSTER, PROCEED TO TRAFALGAF INA BEACH PROCEED TOWARDS SOUTHBROOM I AND TURN RIGHT WITH ALFORD TO R620, PROCE D WITH MARINE DRIVE UVONGO PICK UP AND DF S, PROCEED TO SHELLY BEACH STOP AT ABRI SF I STOP AND DROP OFF PORT SHEPSTONE TECHN ROAD TURN LEFT INTO CORNNER ROAD TURN F	R PICK UP AND DRO BUS STOP PICK UF ED WITH R620 MAR ROP OFF UVONGO PIES PICK UP AND NIKON PROCEED W RIGHT IN MC ARTHI	IN LEFT TO R61 AND PROCEED WITH R61 TOWARDS MUNSTER DP OFF AND PROCEED TOWARDS SAN LAMEER PICK UP AND AND DROP. PROCEED STRAIGHT WITH R61, TURN LEFT TO RINE DRIVE TO MANABA PICK UP AND DROP OFF AT MANABA BUS BUS STOP, PROCEED TO ST MICHAELS PICK UP AND DROP OFF DROP OFF, PROCEED WITH MARINE DRIVE TOWARDS MC UITH R61TURN RIGHT AT QUARRY ROAD INTERSECTION TURN UR STREET TURN RIGHT IN DENNIS SHEPSTONE TURN LEFT IN AME ROUTE BACK TO PORT EDWARD.(CHANGE OF STARTING

K.	194		
AND NO		transport	GAZETTE
QZ		Department:	LGKZNG39-2020-JAN
		Transport	
14	SALIKUME SALIKE	Province of KwaZulu-Nata	al REGION: ALL
12.11	2206FG2206EZ0	0055162 - MARGATE TO PORT EDWAF	RD
	ROAD, PROCEED EDWARD, PICK L THE R620 TOWA	) WITH TOLL THROUGH SOUTHBHRO JP AND DROPOFF AT SAN LAMEER,PI	DRIVE,PICK UP AT VILLA DEL SOL,TURN RIGHT ALFORD AVENUE 61 - TURN LEFT R61 TOLL OM,PICK UP AND DROP OFF SOUTHBROOM,PROCEED ALONG R620 TOWARDS PORT ROCEED ON THE R620 TOWARDS TRAFALGAR,PICK AND DROP OFF AT TRAFALGAR PROCEED ON DFF AT MUNSTER,PROCEED ON THE R620 PICK UP AND DROP OFF AT IZINGOLWENI TURN JE ROUTE BACK TO MARGATE.
12.12	2206FG2206FK0	0055163 - 2. PORT EDWARD /IZINGOL	WENI/BRAEMER/MARGATE ROUTE.
	IZINGOLWENI, T ROAD- ENKOME PROCEED TO BA	URN RIGHT - GRAVEL ROAD BRAEMA NI TOWARDS NZIMANDE, PROCEED A	D, TURN LEFT INTO BRAEMAR ROAD, PROCEED ALONG BRAEMAR ROAD TOWARDS R/ NZIMANDE ROAD, ENKONENI STORE-DROP OFF AND PICK UP, PROCEED ALONG GRAVEL ALONG PASS ENTABENI SCHOOL, PROCEED SOMBISI STORE, TURN LEFT D861 TO WOZA TOWARDS PORT EDWARD PROCEED PAST TONGASI SCHOOL, TONGASI TAXI RANK,BALUNA RANK SAME ROUTE BACK.
12.13	2206FG2206FQ0	0055164 - PORT EDWARD TO WOZA	
	BEACH, TURN LI TURN RIGHT INT	EFT TOWARDS IZINGOLWENI, NZIMAŁ	MAIN ROAD ROBOTS PROCEED R61 TOLL TOWARDS MARGATE, PROCEED R61 PAST PALM (WE ROAD - TAR ROAD PROCEED TO THE OLD MUNSTER ROAD – MUNSTER SHOPPING CENTRE, S JERICO STORE, PICK UP AND DROP OFF AT GATE STORE, TONGASI ROAD D1097,TURN RIGHT OZA ROAD, TURN LEFT TO PORT EDWARD TAXI RANK.
12.14	2206FG2206LS10	0055170 - 8. LAMONT ROUTE - MARGA	NTE.
	PICK AND DROP STOP - STOP OF	OFF, MTHOMBOTHI SCHOOL STOPPI F AND PICK UP - DIP TANK, TURN OF	ROAD D1091, STOP MONDE HIGH SCHOOL PROCEED ALONG D1091 GRAVEL ROAD, DLAMINI STOP NG ZONE PROCEED ALONG TO LUDIMOLA CLINIC – PICK AND DROP OFF ZONE, LAMONG BIG F TO SERVICE ROAD NOMWEMABALA, TURN RIGHT TOWARDS SUNDUZA ROAD PROCEED ROUND AT SUNDUZA TAXI RANK USE THE SAME ROUTE BACK TO MARGATE TAXI RANK AND
12.15	2206FG220BGG0	00194259 - PORT EDWARD TO WOZA	NZIMAKWE ROUTE.
	TURN LEFT TOW	ARDS IZINGOLWENI. NZIMAKWE RO ENI GRAVEL ROAD PASS JERICHO ST	MAIN ROAD ROBOT, PROCEED R61 TOLL TOWARDS MARGATE, PROCEED R61 PALM BEACH, ADTARR ROAD, PROCEED TO MUNSTER ROAD ?MUNSTER SHOPPING CENTRE, TURN RIGHT 'ORE PICK UP AND DROP OFF AT GATE STORE, THONGASI ROAD D1097, TURN RIGHT D0861- ADD, TURN LEFT TO PORT EDWARD TAXI RANK.
12.16	2206FG220BGG0	00194260 - PORT EDWARD - XOLO/ GO	CILIMA ROUTE
	ROAD, TURN RIC ROAD, PROCEE DROP OFF AND	GHT PENDUKA TOWARDS GCILIMA AN D PASS JABULANI STORE D1095 GRA PICK UP, TURN LEFT TO D1092 NKOT	EDWARD TAXI RANK TOWARDS XOLO ROUTE TRIBAL AREA, PORT EDWARD/ IZINGOLWENI TARR ND MARGATE TAXI RANK, PROCEED WITH GRAVEL ROAD PENDUKA MANZAMHLOPHE GRAVEL VEL XOLO SERVICE GRAVEL ROAD, PROCEED ALONG TOWARDS GCILIMA, KWA MKHIZE STORE ? HANENI, TURN AROUND AT NKOTHANEN/THUTHUKA TAXI RANK, TURN RIGHT OKHUSHWINI ZO TAXI RANK, TURN AROUND SAME BACK.
12.17	220BGG2206EZ0	0194262 - PORT EDWARD TO MARGA	TE.
	PICK UP AND DF DROP OFF MAR	ROP OFF AT MUNSTER, PROCEED TO INA BEACH PROCEED TOWARDS SO	IE ROBOT, AT THE ROBOT TURN LEFT TO R61 AND PROCEED WITH R61 TOWARDS MUNSTER TRAFALGAR PICK UP AND DROP OFF AND PROCEED TOWARDS SAN LAMEER PICK UP AND UTHBROOM BUS STOP PICK UP AND DROP OFF, PROCEED STRAIGHT WITH R61, TURN LEFT TO 1620, PROCEED WITH R620 TO EMOYENI TAXI RANK, SAME ROUTE BACK TO THE RANK.
12.18	220BGG2206FG0	00194258 - PORT EDWARD / BRAEMAR	R/IZINGOLWENI/ MARGATE ROUTE
	IZINGOLWENI, T ROAD – ENKONE PROCEED TO BI	URN RIGHT- GRAVEL ROAD BREAME ENI TOWARDS NZIMAKWE, PROCEEL HAMBULA TAXI RANK, THONGASI RO/	PORT EDWARD TURN LEFT INTO BREAMER ROAD. PROCEED ALONG BREAMER ROAD TOWARDS R /NZIMAKWE ROAD, ENKONENI STORE- DROP OFF AND PICK UP, PROCEED ALONG GRAVEL D ALONG, PASS ENTABENI SCHOOL, PROCEED SOMPISI STORE, TURN LEFT D861 TO WOZA, AD TOWARDS PORT EDWARD, PROCEED PASS THONGASI SCHOOL, THONGASI TAXI RANK, RD TAXI RANK, SAME ROUTINE BACK.
12.19	220BGY2206EZ0	0194266LAMONT ROUTE- MARGAT	Ε.
	STOP PICK UP A LAMONT BIG ST	ND DROP OFF, MTHOMBOTHI SCHOO	ROAD D1091, STOP MLONDE HIGH SCHOOL, PROCEED ALONG D1091 GRAVEL ROAD, DLAMINI DL STOPPING ZONE, PROCEED ALONG TO LUDIMALA CLINIC PICK UP AND DROP OFF ZONE, ANK, TURN OFF TO SERVICE ROAD NGWEMABALA, TURN TOWARDS SUNDUZA TAXI RANK. USE ID RETURN.

		<b>transport</b> Department: Transport Province of KwaZulu-Natal		GAZETTE LGKZNG39-2020-JAN REGION: ALL
	SAUNE	Province of Kwazulu-Natal		
1) 3)	Applicant: AM S ID NO. 65011855		2) 4)	Gazette Number: LGKZNG39-2020-JAN Applicant Address: P.O BOX 1238 MARGATE 4275
5)	Existing Licence ID NO. NOT APP	e Holder: NOT APPLICABLE PLICABLE	6)	Existing Licence Holder Address: NOT APPLICABLE
7)	Type of applicat	tion: NEW OPERATING LICENCE	8)	Operating Licence Number: NOTAVAILABLE
9)	Vehicle Type: M	IINIBUS	10)	1 X 15 (SEATED) + 0 (STANDING)
11)	Region: UGU-O	GWINI		
12.1	22067A22067A00 PASSENGERS E		WITHIN THE PRO	/INCE OF KZN ONLY. NO PICKING UP OR SETTING DOWN OF
12.2	PORT EDWARD GCILIMA AND TO STORE D1095 G LEFT TO D1092	OWARDS MARGATE TAXI RANK PROCEED WITH G RAVEL XOLO SERVICE GRAVEL ROAD PROCEED A	A, PORT EDWARD / RAVEL ROAD -PEN ALONG TOWARDS TAXI RANK, TURN F	/ IZINGOLWENI TAR ROAD, TURN RIGHT PENDUKA TOWARDS DUKA MANZAMHLOPHE GRAVEL ROAD PROCEED PASS JABULANI GDILIMA, KWAMKHIZA STORE - DROP OFF AND PICK UP TURN RIGHT - OKHUSHWINI GRAVEL ROAD - THOKOTHE ROAD - SERVICE
12.3	2206EO2206EZ0	00194263 - GCILIMA TO MARGATE GCILIMA TAXI RA	ANK.	
	D203- BHOKODI TURN LEFT R61	SA, STOP AT MHLABULUNGILE SCHOOL, THANDO	KUHLE STORE/SHA	OL PICK UP DROP OFF MQADI STOPPING ZONE, TURN RIGHT XKA STORE DROP OFF AND PICK UP, PROCEED ALONG D203, RIGHT AT ALFORD AVENUE, TURN LEFT IN MARINE DRIVE, TURN
12.4	2206EO2206EZ0	0194265 - 8.GCILIMA ROUTE TO MARGATE.		
	STOPPING ZON PROCEED ALON	E TURN RIGHT D203 BHOKODISA, STOP AT MHLAE	BULUNGILE SCHOO	INI MBAMBI HIGH SCHOOL PICK UP AND DROP OFF, MQADI )L, THANDOKUHLE / SHAKA STORE DROP OFF AND PICK UP, MSGATE TURN OFF, TURN LEFT IN MARINE DRIVE, TURN RIGHT
12.5	2206EV2206EZ0	0055166 - GCILIMA TO MARGATE		
	ZONE, TURN RIG D203, TURN LEF	GHT D203 - BHODISA, STOP AT MHLABULUNGILE S	SCHOOL, THANDON SGATE TURN OFF, <sup>-</sup>	IBAMBI HIGH SCHOOL PICK UP AND DROP OFF, MQADI STOPPING UHLE / SHAKA STORE DROP OFF AND PICK UP PROCEED ALONG FURN RIGHT AT ALFORD AVENUE, TURN LEFT IN MARINE DRIVE,
12.6	2206EV2206EZ0	0194264 - MVUTSHINI TO MARGATE.		
	D1091 AT BANG RIGHT INTO FAS DRIVE TURN RI	UNI STORE PICK UP BANGUNI STORE, PROCEED SCADALE ROAD TO RAMSGATE PICK UP AND DRO GHT TO MARGATE TAXI RANK, SAME ROUTE BAC	THEN TURN LEFT I	NKUNTSHANE PICK UP AT MBHELE BUS STOP, TURN RIGHT TO NTO GRAVEL ROAD OATLANDS TOWARDS GAMALAKHE, TURN TURN LEFT WITH R620 TO MARGATE-PROCEED WITH MARINE
12.7	FROM MARGATI SOUTHBROOM, AT GCILIMA PHA	TURN RIGHT INTO BUSHY VALE NO.1 PROCEED O ATHWA HIGH SCHOOL, TURN ON THE R102MARINA KE RAMSGATE TURN OFF ON TOLL ROAD, TURN F	ON GRAVEL ROAD ( A BEACH, PICK AND	61 TOWARDS RAMSGATE, USE OLD RAMSGATE ROAD - ROAD AT COME OUT AT BUSHY VALE NO.3 D337 - MARINA BEACH, PICK UP D DROP OFF ZONE AT SOUTHBROOM, TURN LEFT ON THE R102 TO AVENUE, TURN LEFT IN R61 MARINE DRIVE TURN RIGHT INTO
12.8	2206EZ22067A0	0055168 - MVUSHINI TO MARGATE		
	GRAVEL ROAD INTO GRAVEL R STOP AT MBHEI	- OATSLANDS - TOWARDS GAMALAKHE, TURN RIG ROAD, PICK UP AND DROP OFF AT THE STAR POIN	GHT INTO D1097,TU ITS RANK, MVUTSH	NE DRIVE ,TURN RIGHT INTO FASCADALE ROAD TURN RIGHT INTO RN LEFT INTO D1091 AT BUNGANI STORE PROCEED STRAIGHT INI STOP - OFF AND PICK UP, WILTON ROAD - PROCEED LEFT IANE ROAD GRAVEL ,TURN AROUND AT MANKUTSHANE RANK
12.9	2206FG21008S1	0055171 - PORT EDWARD TO PORT SHEPSTONE		
	DRIVE - GOLDEI SEA PROCEED WITH MARINE D MCDONALDS FA INTERSECTION, SHEPSTONE, TU	N MOON, DROP OFF IN MARINE DRIVE - UVONGO MARINE DRIVE R61 TOWARDS SHELLY BEACH, ST RRIVE, STOP AND PICK UP IN MARINE DRIVE (OLD ARM, STOP AND DROP OFF AT PORT SHEPSTONE , TURN LEFT IN BAZELY ROAD, TURN LEFT IN CON JRN LEFT IN RYDER STREET ACROSS NELSON M	BUS STOP UVONG TOP AT ABRIE SPIE DRIVE-IN), PROCE TECHNIKON PROC INER STREET, TUR	IVE TOWARDS SHELLEY BEACH, MANABA PICK UP ON MARINE O - MARINE DRIVE PICK UP AND DROP OFF AT ST. MICHAEL-ON- S MARINE DRIVE AT PICK UP AND DROP OFF ZONE PROCEED ED WITH MARINE DRIVE-PICK UP AND DROP OFF AT OLD SEED WITH THE R61 - TURN RIGHT AT QUARRY ROAD N RIGHT IN MCARTHUR STREET, TURN RIGHT IN DENNIS O PORT SHEPSTONE TAXI RANK SAME ROUTE BACK.
12.10	2206FG22067A0	0194261 - PORT EDWARD TO PORT SHEPSTONE		
	PICK UP AND DI DROP OFF MAR ALFORD ROAD J STOP, PROCEEI AT ST MICHAEL DONALDS FARM LEFT IN BAZLEY RYDER STREET	ROP OFF AT MUNSTER, PROCEED TO TRAFALGAF INA BEACH PROCEED TOWARDS SOUTHBROOM F AND TURN RIGHT WITH ALFORD TO R620, PROCE D WITH MARINE DRIVE UVONGO PICK UP AND DR S, PROCEED TO SHELLY BEACH STOP AT ABRI SF $\Lambda$ STOP AND DROP OFF PORT SHEPSTONE TECHN Y ROAD TURN LEFT INTO CORNNER ROAD TURN R	R PICK UP AND DRO BUS STOP PICK UP ED WITH R620 MAF ROP OFF UVONGO PIES PICK UP AND I UIKON PROCEED W RIGHT IN MC ARTHU	N LEFT TO R61 AND PROCEED WITH R61 TOWARDS MUNSTER POFF AND PROCEED TOWARDS SAN LAMEER PICK UP AND AND DROP, PROCEED STRAIGHT WITH R61, TURN LEFT TO RINE DRIVE TO MANABA PICK UP AND DROP OFF AT MANABA BUS BUS STOP, PROCEED TO ST MICHAELS PICK UP AND DROP OFF DROP OFF, PROCEED WITH MARINE DRIVE TOWARDS MC TITH R61TURN RIGHT AT QUARRY ROAD INTERSECTION TURN JR STREET TURN RIGHT IN DENNIS SHEPSTONE TURN LEFT IN ME ROUTE BACK TO PORT EDWARD.(CHANGE OF STARTING

*	194		
		transport	GAZETTE
QZ		Department:	LGKZNG39-2020-JAN
		Transport	REGION: ALL
	SISTINUME SAME	Province of KwaZulu-Nata	I REGION: ALL
12.11	2206FG2206EZ0	0055162 - MARGATE TO PORT EDWAF	RD
	ROAD, PROCEED EDWARD, PICK L THE R620 TOWA	) WITH TOLL THROUGH SOUTHBHRO JP AND DROPOFF AT SAN LAMEER,PF	DRIVE,PICK UP AT VILLA DEL SOL,TURN RIGHT ALFORD AVENUE 61 - TURN LEFT R61 TOLL OM,PICK UP AND DROP OFF SOUTHBROOM,PROCEED ALONG R620 TOWARDS PORT ROCEED ON THE R620 TOWARDS TRAFALGAR,PICK AND DROP OFF AT TRAFALGAR PROCEED ON PFF AT MUNSTER,PROCEED ON THE R620 PICK UP AND DROP OFF AT IZINGOLWENI TURN ME ROUTE BACK TO MARGATE.
12.12	2206FG2206FK0	0055163 - 2. PORT EDWARD /IZINGOL	WENI/BRAEMER/MARGATE ROUTE.
	IZINGOLWENI, T ROAD- ENKOME PROCEED TO BA	URN RIGHT - GRAVEL ROAD BRAEMA NI TOWARDS NZIMANDE, PROCEED A	D, TURN LEFT INTO BRAEMAR ROAD, PROCEED ALONG BRAEMAR ROAD TOWARDS R/ NZIMANDE ROAD, ENKONENI STORE-DROP OFF AND PICK UP, PROCEED ALONG GRAVEL ALONG PASS ENTABENI SCHOOL, PROCEED SOMBISI STORE, TURN LEFT D861 TO WOZA TOWARDS PORT EDWARD PROCEED PAST TONGASI SCHOOL, TONGASI TAXI RANK,BALUNA RANK SAME ROUTE BACK.
12.13	2206FG2206FQ0	0055164 - PORT EDWARD TO WOZA	
	BEACH, TURN LI TURN RIGHT INT	EFT TOWARDS IZINGOLWENI, NZIMAH TO IZINGOLWENI GRAVEL ROAD PASS	MAIN ROAD ROBOTS PROCEED R61 TOLL TOWARDS MARGATE, PROCEED R61 PAST PALM (WE ROAD - TAR ROAD PROCEED TO THE OLD MUNSTER ROAD – MUNSTER SHOPPING CENTRE, S JERICO STORE, PICK UP AND DROP OFF AT GATE STORE, TONGASI ROAD D1097,TURN RIGHT 2ZA ROAD, TURN LEFT TO PORT EDWARD TAXI RANK.
12.14	2206FG2206LS10	0055170 - 8. LAMONT ROUTE - MARGA	ITE.
	PICK AND DROP STOP - STOP OF	OFF, MTHOMBOTHI SCHOOL STOPPI F AND PICK UP - DIP TANK, TURN OF	ROAD D1091, STOP MONDE HIGH SCHOOL PROCEED ALONG D1091 GRAVEL ROAD, DLAMINI STOP NG ZONE PROCEED ALONG TO LUDIMOLA CLINIC – PICK AND DROP OFF ZONE, LAMONG BIG F TO SERVICE ROAD NOMWEMABALA, TURN RIGHT TOWARDS SUNDUZA ROAD PROCEED ROUND AT SUNDUZA TAXI RANK USE THE SAME ROUTE BACK TO MARGATE TAXI RANK AND
12.15	2206FG220BGG0	00194259 - PORT EDWARD TO WOZA /	NZIMAKWE ROUTE.
	TURN LEFT TOW	ARDS IZINGOLWENI. NZIMAKWE ROA ENI GRAVEL ROAD PASS JERICHO ST	MAIN ROAD ROBOT, PROCEED R61 TOLL TOWARDS MARGATE, PROCEED R61 PALM BEACH, ADTARR ROAD, PROCEED TO MUNSTER ROAD ?MUNSTER SHOPPING CENTRE, TURN RIGHT ORE PICK UP AND DROP OFF AT GATE STORE, THONGASI ROAD D1097, TURN RIGHT D0861- ADD, TURN LEFT TO PORT EDWARD TAXI RANK.
12.16	2206FG220BGG0	00194260 - PORT EDWARD - XOLO/ GO	CILIMA ROUTE
	ROAD, TURN RIC ROAD, PROCEE DROP OFF AND	GHT PENDUKA TOWARDS GCILIMA AN D PASS JABULANI STORE D1095 GRA PICK UP, TURN LEFT TO D1092 NKOT	EDWARD TAXI RANK TOWARDS XOLO ROUTE TRIBAL AREA, PORT EDWARD/ IZINGOLWENI TARR ND MARGATE TAXI RANK, PROCEED WITH GRAVEL ROAD PENDUKA MANZAMHLOPHE GRAVEL VEL XOLO SERVICE GRAVEL ROAD, PROCEED ALONG TOWARDS GCILIMA, KWA MKHIZE STORE ? HANENI, TURN AROUND AT NKOTHANEN/THUTHUKA TAXI RANK, TURN RIGHT OKHUSHWINI ZO TAXI RANK, TURN AROUND SAME BACK.
12.17	220BGG2206EZ0	0194262 - PORT EDWARD TO MARGA	TE.
	PICK UP AND DF DROP OFF MAR	ROP OFF AT MUNSTER, PROCEED TO INA BEACH PROCEED TOWARDS SO	IE ROBOT, AT THE ROBOT TURN LEFT TO R61 AND PROCEED WITH R61 TOWARDS MUNSTER TRAFALGAR PICK UP AND DROP OFF AND PROCEED TOWARDS SAN LAMEER PICK UP AND UTHBROOM BUS STOP PICK UP AND DROP OFF, PROCEED STRAIGHT WITH R61, TURN LEFT TO 620, PROCEED WITH R620 TO EMOYENI TAXI RANK, SAME ROUTE BACK TO THE RANK.
12.18	220BGG2206FG0	00194258 - PORT EDWARD / BRAEMAF	X/IZINGOLWENI/ MARGATE ROUTE
	IZINGOLWENI, T ROAD – ENKONE PROCEED TO BE	URN RIGHT- GRAVEL ROAD BREAME ENI TOWARDS NZIMAKWE, PROCEED HAMBULA TAXI RANK, THONGASI ROA	PORT EDWARD TURN LEFT INTO BREAMER ROAD. PROCEED ALONG BREAMER ROAD TOWARDS R /NZIMAKWE ROAD, ENKONENI STORE- DROP OFF AND PICK UP, PROCEED ALONG GRAVEL D ALONG, PASS ENTABENI SCHOOL, PROCEED SOMPISI STORE, TURN LEFT D861 TO WOZA, AD TOWARDS PORT EDWARD, PROCEED PASS THONGASI SCHOOL, THONGASI TAXI RANK, RD TAXI RANK, SAME ROUTINE BACK.
12.19	220BGY2206EZ0	0194266LAMONT ROUTE- MARGAT	E
	STOP PICK UP A LAMONT BIG ST	ND DROP OFF, MTHOMBOTHI SCHOO	ROAD D1091, STOP MLONDE HIGH SCHOOL, PROCEED ALONG D1091 GRAVEL ROAD, DLAMINI DL STOPPING ZONE, PROCEED ALONG TO LUDIMALA CLINIC PICK UP AND DROP OFF ZONE, ANK, TURN OFF TO SERVICE ROAD NGWEMABALA, TURN TOWARDS SUNDUZA TAXI RANK. USE ID RETURN.

~		transport		GAZETTE
2		Department:		
		Transport		REGION: ALL
	SAME	Province of KwaZulu-Natal		
1)		nber: APP0120505	2)	Gazette Number: LGKZNG39-2020-JAN
3)	Applicant: AM S ID NO. 65011855	554087	4)	Applicant Address: P.O BOX 1238
	Association: BA	MBANANI TAXI ASSOCIATION(KZN)		MARGATE 4275
5)	Existing Licence ID NO. NOT APP	e Holder: NOT APPLICABLE PLICABLE	6)	Existing Licence Holder Address: NOT APPLICABLE
7)	Type of applicat	tion: NEW OPERATING LICENCE	8)	Operating Licence Number: NOTAVAILABLE
9)	Vehicle Type: M	INIBUS	10)	1 X 15 (SEATED) + 0 (STANDING)
11)	Region: UGU-O			
12.1	22067A22067A00 PASSENGERS E		WITHIN THE PROV	INCE OF KZN ONLY. NO PICKING UP OR SETTING DOWN OF
12.2	PORT EDWARD GCILIMA AND TO STORE D1095 G LEFT TO D1092	OWARDS MARGATE TAXI RANK PROCEED WITH GF RAVEL XOLO SERVICE GRAVEL ROAD PROCEED A	A, PORT EDWARD / RAVEL ROAD -PEN ALONG TOWARDS TAXI RANK, TURN F	IZINGOLWENI TAR ROAD, TURN RIGHT PENDUKA TOWARDS DUKA MANZAMHLOPHE GRAVEL ROAD PROCEED PASS JABULANI GDILIMA, KWAMKHIZA STORE - DROP OFF AND PICK UP TURN RIGHT - OKHUSHWINI GRAVEL ROAD - THOKOTHE ROAD - SERVICE
12.3	2206EO2206EZ0	0194263 - GCILIMA TO MARGATE GCILIMA TAXI RA	NK.	
	D203- BHOKODI TURN LEFT R61	SA, STOP AT MHLABULUNGILE SCHOOL, THANDOR	<b>KUHLE STORE/SHA</b>	DL PICK UP DROP OFF MQADI STOPPING ZONE, TURN RIGHT KA STORE DROP OFF AND PICK UP, PROCEED ALONG D203, RIGHT AT ALFORD AVENUE, TURN LEFT IN MARINE DRIVE, TURN
12.4	2206EO2206EZ0	0194265 - 8.GCILIMA ROUTE TO MARGATE.		
	STOPPING ZONI PROCEED ALON	E TURN RIGHT D203 BHOKODISA, STOP AT MHLAB	ULUNGILE SCHOO TURN LEFT AT RA	NI MBAMBI HIGH SCHOOL PICK UP AND DROP OFF, MQADI L, THANDOKUHLE / SHAKA STORE DROP OFF AND PICK UP, MSGATE TURN OFF, TURN LEFT IN MARINE DRIVE, TURN RIGHT
12.5	2206EV2206EZ0	0055166 - GCILIMA TO MARGATE		
	ZONE, TURN RIC D203, TURN LEF	GHT D203 - BHODISA, STOP AT MHLABULUNGILE S	CHOOL, THANDOK GATE TURN OFF, T	IBAMBI HIGH SCHOOL PICK UP AND DROP OFF, MQADI STOPPING UHLE / SHAKA STORE DROP OFF AND PICK UP PROCEED ALONG URN RIGHT AT ALFORD AVENUE, TURN LEFT IN MARINE DRIVE,
12.6	2206EV2206EZ0	0194264 - MVUTSHINI TO MARGATE.		
	FROM MVUTSHINI STAR POINTS TAXI RANK, PROCEED WITH GRAVEL ROAD TO MANKUNTSHANE PICK UP AT MBHELE BUS STOP, TURN RIGHT TO D1091 AT BANGUNI STORE PICK UP BANGUNI STORE, PROCEED THEN TURN LEFT INTO GRAVEL ROAD OATLANDS TOWARDS GAMALAKHE, TURN RIGHT INTO FASCADALE ROAD TO RAMSGATE PICK UP AND DROP OFF RAMSGATE TURN LEFT WITH R620 TO MARGATE-PROCEED WITH MARINE DRIVE TURN RIGHT TO MARGATE TAXI RANK, SAME ROUTE BACK TO MVUTSHINI.			
12.7	FROM MARGATI SOUTHBROOM, AT GCILIMA PHA	TURN RIGHT INTO BUSHY VALE NO.1 PROCEED O ATHWA HIGH SCHOOL, TURN ON THE R102MARINA KE RAMSGATE TURN OFF ON TOLL ROAD, TURN R	N GRAVEL ROAD ( BEACH, PICK AND	S1 TOWARDS RAMSGATE, USE OLD RAMSGATE ROAD - ROAD AT COME OUT AT BUSHY VALE NO.3 D337 - MARINA BEACH, PICK UP I DROP OFF ZONE AT SOUTHBROOM, TURN LEFT ON THE R102 TO AVENUE, TURN LEFT IN R61 MARINE DRIVE TURN RIGHT INTO
12.8	2206EZ22067A00	0055168 - MVUSHINI TO MARGATE		
	GRAVEL ROAD - INTO GRAVEL R STOP AT MBHEL	- OATSLANDS - TOWARDS GAMALAKHE, TURN RIG OAD, PICK UP AND DROP OFF AT THE STAR POINT	HT INTO D1097,TU TS RANK, MVUTSH	NE DRIVE ,TURN RIGHT INTO FASCADALE ROAD TURN RIGHT INTO RN LEFT INTO D1091 AT BUNGANI STORE PROCEED STRAIGHT INI STOP - OFF AND PICK UP, WILTON ROAD - PROCEED LEFT ANE ROAD GRAVEL ,TURN AROUND AT MANKUTSHANE RANK
12.9	2206FG21008S1	0055171 - PORT EDWARD TO PORT SHEPSTONE		
	DRIVE - GOLDEN SEA PROCEED I WITH MARINE D MCDONALDS FA INTERSECTION,	N MOON, DROP OFF IN MARINE DRIVE - UVONGO E MARINE DRIVE R61 TOWARDS SHELLY BEACH, STO IRIVE, STOP AND PICK UP IN MARINE DRIVE (OLD E ARM, STOP AND DROP OFF AT PORT SHEPSTONE TURN LEFT IN BAZELY ROAD, TURN LEFT IN CONI	BUS STOP UVONG OP AT ABRIE SPIE DRIVE-IN), PROCEE TECHNIKON PROC NER STREET, TURI	VE TOWARDS SHELLEY BEACH, MANABA PICK UP ON MARINE D - MARINE DRIVE PICK UP AND DROP OFF AT ST. MICHAEL-ON- S MARINE DRIVE AT PICK UP AND DROP OFF ZONE PROCEED ED WITH MARINE DRIVE-PICK UP AND DROP OFF AT OLD EED WITH MARINE DRIVE-PICK UP AND DROP OFF AT OLD RIGHT IN MCARTHUR STREET, TURN RIGHT IN DENNIS D PORT SHEPSTONE TAXI RANK SAME ROUTE BACK.
12.10	2206FG22067A0	0194261 - PORT EDWARD TO PORT SHEPSTONE		
	PICK UP AND DF DROP OFF MAR ALFORD ROAD / STOP, PROCEEI AT ST MICHAEL: DONALDS FARM LEFT IN BAZLEY RYDER STREET	ROP OFF AT MUNSTER, PROCEED TO TRAFALGAR INA BEACH PROCEED TOWARDS SOUTHBROOM B AND TURN RIGHT WITH ALFORD TO R620, PROCEE D WITH MARINE DRIVE UVONGO PICK UP AND DR0 S, PROCEED TO SHELLY BEACH STOP AT ABRI SP Ø STOP AND DROP OFF PORT SHEPSTONE TECHNI Y ROAD TURN LEFT INTO CORNNER ROAD TURN R	PICK UP AND DRC US STOP PICK UP ED WITH R620 MAR OP OFF UVONGO IES PICK UP AND E IKON PROCEED W IGHT IN MC ARTHL	N LEFT TO R61 AND PROCEED WITH R61 TOWARDS MUNSTER POFF AND PROCEED TOWARDS SAN LAMEER PICK UP AND AND DROP. PROCEED STRAIGHT WITH R61, TURN LEFT TO INE DRIVE TO MANABA PICK UP AND DROP OFF AT MANABA BUS BUS STOP, PROCEED TO ST MICHAELS PICK UP AND DROP OFF PROCEED WITH MARINE DRIVE TOWARDS MC ITH R61TURN RIGHT AT QUARRY ROAD INTERSECTION TURN IR STREET TURN RIGHT IN DENNIS SHEPSTONE TURN LEFT IN ME ROUTE BACK TO PORT EDWARD.(CHANGE OF STARTING

*	1000		
		transport	GAZETTE
02		Department:	LGKZNG39-2020-JAN
		Transport	
	SISTINUME SAUVE	Province of KwaZulu-Nata	al REGION: ALL
12.11	2206FG2206EZ0	0055162 - MARGATE TO PORT EDWA	RD
	ROAD, PROCEED EDWARD, PICK L THE R620 TOWA	) WITH TOLL THROUGH SOUTHBHRO JP AND DROPOFF AT SAN LAMEER,P	DRIVE,PICK UP AT VILLA DEL SOL,TURN RIGHT ALFORD AVENUE 61 - TURN LEFT R61 TOLL OM,PICK UP AND DROP OFF SOUTHBROOM,PROCEED ALONG R620 TOWARDS PORT ROCEED ON THE R620 TOWARDS TRAFALGAR,PICK AND DROP OFF AT TRAFALGAR PROCEED ON DFF AT MUNSTER,PROCEED ON THE R620 PICK UP AND DROP OFF AT IZINGOLWENI TURN WE ROUTE BACK TO MARGATE.
12.12	2206FG2206FK0	0055163 - 2. PORT EDWARD /IZINGOL	WENI/BRAEMER/MARGATE ROUTE.
	IZINGOLWENI, T ROAD- ENKOME PROCEED TO BA	URN RIGHT - GRAVEL ROAD BRAEMA NI TOWARDS NZIMANDE, PROCEED	RD, TURN LEFT INTO BRAEMAR ROAD, PROCEED ALONG BRAEMAR ROAD TOWARDS RR/ NZIMANDE ROAD, ENKONENI STORE-DROP OFF AND PICK UP, PROCEED ALONG GRAVEL ALONG PASS ENTABENI SCHOOL, PROCEED SOMBISI STORE, TURN LEFT D861 TO WOZA TOWARDS PORT EDWARD PROCEED PAST TONGASI SCHOOL, TONGASI TAXI RANK,BALUNA RANK SAME ROUTE BACK.
12.13	2206FG2206FQ0	0055164 - PORT EDWARD TO WOZA	
	BEACH, TURN LI TURN RIGHT INT	EFT TOWARDS IZINGOLWENI, NZIMAI TO IZINGOLWENI GRAVEL ROAD PAS	MAIN ROAD ROBOTS PROCEED R61 TOLL TOWARDS MARGATE, PROCEED R61 PAST PALM KWE ROAD - TAR ROAD PROCEED TO THE OLD MUNSTER ROAD – MUNSTER SHOPPING CENTRE, S JERICO STORE, PICK UP AND DROP OFF AT GATE STORE, TONGASI ROAD D1097,TURN RIGHT OZA ROAD, TURN LEFT TO PORT EDWARD TAXI RANK.
12.14	2206FG2206LS10	0055170 - 8. LAMONT ROUTE - MARGA	ATE.
	PICK AND DROP STOP - STOP OF	OFF, MTHOMBOTHI SCHOOL STOPP F AND PICK UP - DIP TANK, TURN OF	ROAD D1091, STOP MONDE HIGH SCHOOL PROCEED ALONG D1091 GRAVEL ROAD, DLAMINI STOP ING ZONE PROCEED ALONG TO LUDIMOLA CLINIC – PICK AND DROP OFF ZONE, LAMONG BIG IF TO SERVICE ROAD NOMWEMABALA, TURN RIGHT TOWARDS SUNDUZA ROAD PROCEED IROUND AT SUNDUZA TAXI RANK USE THE SAME ROUTE BACK TO MARGATE TAXI RANK AND
12.15	2206FG220BGG0	00194259 - PORT EDWARD TO WOZA	/ NZIMAKWE ROUTE.
	TURN LEFT TOW	VARDS IZINGOLWENI. NZIMAKWE RO ENI GRAVEL ROAD PASS JERICHO S	MAIN ROAD ROBOT, PROCEED R61 TOLL TOWARDS MARGATE, PROCEED R61 PALM BEACH, ADTARR ROAD, PROCEED TO MUNSTER ROAD ?MUNSTER SHOPPING CENTRE, TURN RIGHT FORE PICK UP AND DROP OFF AT GATE STORE, THONGASI ROAD D1097, TURN RIGHT D0861- JADD, TURN LEFT TO PORT EDWARD TAXI RANK.
12.16	2206FG220BGG0	00194260 - PORT EDWARD - XOLO/ GO	CILIMA ROUTE
	ROAD, TURN RIC ROAD, PROCEE DROP OFF AND	GHT PENDUKA TOWARDS GCILIMA A D PASS JABULANI STORE D1095 GRA PICK UP, TURN LEFT TO D1092 NKOT	EDWARD TAXI RANK TOWARDS XOLO ROUTE TRIBAL AREA, PORT EDWARD/ IZINGOLWENI TARR ND MARGATE TAXI RANK, PROCEED WITH GRAVEL ROAD PENDUKA MANZAMHLOPHE GRAVEL IVEL XOLO SERVICE GRAVEL ROAD, PROCEED ALONG TOWARDS GCILIMA, KWA MKHIZE STORE ? IHANENI, TURN AROUND AT NKOTHANEN/ITHUTHUKA TAXI RANK, TURN RIGHT OKHUSHWINI ZO TAXI RANK, TURN AROUND SAME BACK.
12.17	220BGG2206EZ0	0194262 - PORT EDWARD TO MARGA	ITE.
	PICK UP AND DF DROP OFF MAR	ROP OFF AT MUNSTER, PROCEED TO INA BEACH PROCEED TOWARDS SO	HE ROBOT, AT THE ROBOT TURN LEFT TO R61 AND PROCEED WITH R61 TOWARDS MUNSTER TRAFALGAR PICK UP AND DROP OFF AND PROCEED TOWARDS SAN LAMEER PICK UP AND UTHBROOM BUS STOP PICK UP AND DROP OFF, PROCEED STRAIGHT WITH R61, TURN LEFT TO R620, PROCEED WITH R620 TO EMOYENI TAXI RANK, SAME ROUTE BACK TO THE RANK.
12.18	220BGG2206FG0	00194258 - PORT EDWARD / BRAEMA	R/IZINGOLWENI/ MARGATE ROUTE
	IZINGOLWENI, T ROAD – ENKONE PROCEED TO BE	URN RIGHT- GRAVEL ROAD BREAME ENI TOWARDS NZIMAKWE, PROCEEL HAMBULA TAXI RANK, THONGASI RO	PORT EDWARD TURN LEFT INTO BREAMER ROAD. PROCEED ALONG BREAMER ROAD TOWARDS R /NZIMAKWE ROAD, ENKONENI STORE- DROP OFF AND PICK UP, PROCEED ALONG GRAVEL D ALONG, PASS ENTABENI SCHOOL, PROCEED SOMPISI STORE, TURN LEFT D861 TO WOZA, AD TOWARDS PORT EDWARD, PROCEED PASS THONGASI SCHOOL, THONGASI TAXI RANK, RD TAXI RANK, SAME ROUTINE BACK.
12.19	220BGY2206EZ0	0194266LAMONT ROUTE- MARGAT	Ε.
	STOP PICK UP A LAMONT BIG ST	ND DROP OFF, MTHOMBOTHI SCHOO	ROAD D1091, STOP MLONDE HIGH SCHOOL, PROCEED ALONG D1091 GRAVEL ROAD, DLAMINI DL STOPPING ZONE, PROCEED ALONG TO LUDIMALA CLINIC PICK UP AND DROP OFF ZONE, ANK, TURN OFF TO SERVICE ROAD NGWEMABALA, TURN TOWARDS SUNDUZA TAXI RANK. USE ND RETURN.

Service of the servic		transport		GAZETTE
2		Transport Province of KwaZulu-Natal		REGION: ALL
1)	Application Nun	nber: APP0120552	2)	Gazette Number: LGKZNG39-2020-JAN
3)	Applicant: LM S ID NO. 65050660 Association: UN		4)	Applicant Address: NTSIKENI LOCATION UMZIMKHULU
5)	Existing Licence ID NO. NOT APF	e Holder: NOT APPLICABLE PLICABLE	6)	3297 Existing Licence Holder Address: NOT APPLICABLE
7)	Type of applicat	tion: NEW OPERATING LICENCE	8)	Operating Licence Number: LGKZN0503000280
9)	Vehicle Type: M	IINIBUS TAXI	10)	1 X 9-16 (SEATED) + 0 (STANDING)
11)	Region: SISON	KE		
12.1	PROCEED AND PROCEED AND	PASS MALENE SAW MILL PROCEED AND CROSS NGWANGW CROSS UMZIMKULU BRIDGE PROCEED PASS MONDI,CREIG CEED AND PASS NCOMANI HIGH SCHOOL PROCEED AND TU	/ANE BR HTON PI	XI RANK FROM UMZIMKULU RIVERSIDE TAXI RANK JOIN T& ROAD IDGE PROCEED AND PASS SANYONGWANA HIGH SCHOOL ROCEED TURN RIGHT JOIN T52 PROCEED AND PASS MAHEHLE HT TO JOIN R56 AND TURN RIGHT TO UMZIMKULU TAXI RANK AND
12.2	PROCEED AND	1047056 - FROM UMZIMKULU TAXI RANK TURN RIGHT JOIN R PASS RIETVLEI LOCATION PROCEED AND PASS NGQUMAR JOIN HOPE STREET TURN RIGHT JOIN DOWER STREET TO F	HENI JU	
12.3	JOIN R617 PASS HARRISMITH, W VOLSOORUS TA DROP-OFFS PRI RIGHT JOIN DE TURN LEFT JOIN	S BULWER PROCEED TURN LEFT JOIN N3 PASS MOOI RIVER ARDEN, VILLIERS PLAZA PROCEED AND PASS GROOTVLEI F XI RANK. THERE ARE DROP-OFFS PROCEED AND JOIN N3 F OCEED JOIN HARROW ROAD THROUGH COMMISSIONER ST VILLIERS STREET, TRUMP STREET TURN RIGHT TO (WEST C 4 MTEMI PILISO STREET PROCEED AND JOIN BRE STREET	PASS T PROCEE PROCEE REET PE GATE) SE . THERE	ON JOIN R612 TURN LEFT PROCEED DONNYBROOK TURN RIGHT UGELA TOLL PLAZA PROCEED PASS VAN RENEEN, MONTROSE D AND PASS DE HOEK TOLL PLAZA HEIDELBERG TURN LEFT TO D AND TURN LEFT JOIN M2 TURN LEFT TO CITY DEEP. THERE ARE ROCEED AND TURN RIGHT JOIN RISSIK STREET PROCEED TURN ELBY, MARTIN STREET. THERE ARE DROP-OFFS PROCEED AND ARE DROP-OFFS PROCEED TURN LEFT JOIN RISSIK STREET TREET PROCEED AND TURN LEFT TO JOHANNESBURG PARK CITY
12.4	UMZIMKHULU TA N3 PASS CAMPE ROAD PROCEEL	ERDOWN PASS MARIAN HILL TOLL PLAZA PROCEED AND TU	IRN LEF D TURN	OND PROCEED AND TURN RIGHT JOIN UMLAAS ROAD AND JOIN I TO M1 RICHMOND ROAD OFF RAMP TURN LEFT TO RICHMOND RIGHT TO CROMPTON ROAD TURN LEFT TO M13 PROCEED AND D AND TURN TO DURBAN THEATRE LANE TAXI RANK.
	JOIN N3 TAKE M	113 OFF RAMP PROCEED ON M13 TURN LEFT TO M31 OLD M. DIN N3 PROCEED TURN RIGHT TO BEREA ROAD JOIN WEST S	AIN ROA	R56 PASS IXOPO, PASS RICHMOND TURN RIGHT TO UMLAAS ROAD D (DROP OFF PROCEED AND TURN RIGHT TO CROMPTON TURN AND TURN LEFT TO BROOK ROAD AND TURN RIGHT TO DURBAN
	RETURN ROUTE MARIAN HILL,PA UMZIMKHULU TA	ASS CAMPER DOWN TURN LEFT TO UMLAAS ROAD TURN LE	N LEFT	TO RUSSELL STREET TURN LEFT TO PINE STREET JOIN N3 PASS 56 PASS RICHMOND PASS IXOPO PROCEED TURN RIGHT TO
12.5	3100LL3100LI100	047063 - UMZIMKULU - UMTATA		
	RIETVLEI LOCAT	TION AND HOSPITAL PROCEED AND TURN LEFT JOIN N2 PAS	SS MT. A ASS NOI	I PROCEED AND PASS IBISI LOCATION PROCEED AND PASS YLIFF PASS MT. FRERE. THERE ARE DROP OFFS, PASS QUMBU. RTH CREST CROSS UMTATA BRIDGE PROCEED AND TURN RIGHT. JTE.
12.6	HOPEWELL BRA TAXI RANK AND			CEED AND PASS CARISBROOK STATION PROCEED AND PASS AND SCHOOL PROCEED AND PASS KFC AND TURN RIGHT TO IXOPO
12.7	3100LL12059J10047959 - FROM:UMZIMKULU TO JOHANNESBURG: FROM UMZIMKULU TAXI RANK TURN LEFT JOIN R56 PASS IXOPO PROCEED AND RICHMOND PROCEED AND JOIN ALEXANDER ROAD TURN LEFT AND JOIN CHIEF ALBERT LUTHULI STREET PROCEED JOIN HOWICK ROAD JOIN N3 PROCEED JOIN HOWICK ROAD JOIN N3 PROCEED AND PASS HOWICK, MOOI RIVER PROCEED AND PASS TUGELA PLAZA PROCEED AND PASS VAN RENEEN PROCEED AND PASS MENTROSE PROCEED JOIN N5 TURN RIGHT TO HARRISMITH TAXI RANK, THERE ARE DROP-OFFS PROCEED JOIN N3 TO WARDEN PROCEED AND PASS VILLIERS TOLL PLAZA PROCEED AND PASS HILDELBURG PROCEED AND TURN LEFT TO VOLSRORUS TAXI RANK THERE ARE DROP-OFFS AND JOIN N3 PROCEED AND TURN LEFT JOIN R2 TURN LEFT TO CITYDEEP. THERE ARE DROP-OFFS PROCEED JOIN HARROW ROAD THROUGH COMMISIONER STREET PROCEED AND TURN RIGHT JOIN RISSIK STREET PROCEED TURN RIGHT JOIN DEVILLIERS STREET, TRUMPH STREET TURN RIGHT TO (WEST GATE) SELBY, MARTIN STREET. THERE ARE DROP-OFFS PROCEED AND TURN LEFT JOIN MTEMI PILISO STREET TURN RIGHT JOIN BREE STREET THERE ARE DROP-OFFS PROCEED TURN RIGHT JOIN DEVILLIERS MARTIN STREET TURN LEFT JOIN WANDERES STREET PROCEED AND TURN LEFT TO JOHANNESBURG PARK CITY TAXI RANK AND RETURN ON THE SAME ROUTE.			
12.8	3100LL22068T10	047952 - UMZIMKULU - PIETERMARITZBURG		
	JOIN ALEXANDE JOIN BOSCHOF	R PROCEED TURN LEFT JOIN CHIEF ALBERT STREET PROC TURN LEFT TO SHOPRITE PIETERMARITZBURG TAXI RANK	CEED TU	
12.9	IBISI/SHIP PROC		JMARHE	DCEED AND PASS CLYDSDALE J.S.S. PROCEED AND PASS NI JUNCTION PROCEED AND TURN RIGHT JOIN R56, PASS WIMPY O KOKSTAD TAXI RANK AND RETURN ON THE SAME ROUTE.

		<b>transport</b> Department: Transport Province of KwaZulu-Natal		<b>GAZETTE</b> LGKZNG39-2020-JAN REGION: ALL
1)	Application Nun	nber: APP0120558	2)	Gazette Number: LGKZNG39-2020-JAN
3)	Applicant: KJ SE ID NO. 81091152 Association: NC	218084	4)	Applicant Address: 189 HOWELL ROAD SYDENHAM
5)		Holder: NOT APPLICABLE	6)	4091 Existing Licence Holder Address:
	ID NO. NOT APF	LICABLE		NOT APPLICABLE
7)	Type of applicat	ion: NEW OPERATING LICENCE	8)	Operating Licence Number: 1297402
9)	Vehicle Type: O	THER	10)	1 X 6 (SEATED) + 0 (STANDING)
11)	Region: DURBA	N CENTRAL		
12.1	KZPRERC281339 HOWELL ROAD		NTS WITHIN A RAE	DIUS OF 50 (FIFTY) KILOMETRES THEREFROM AND RETURN TO 189

	transport Department: Transport Province of KwaZulu-Natal		GAZETTE LGKZNG39-2020-JAN REGION: ALL	
1)	Application Number: APP0120561	2)	Gazette Number: LGKZNG39-2020-JAN	
3)	Applicant: GZ MATHENJWA ID NO. 6212035878086 Association: MTUBATUBA TAXI OWNERS L&L DISTANCE ASS.	4)	Applicant Address: P.O. BOX 3477 MTUBATUBA 3935	
5)	Existing Licence Holder: NOT APPLICABLE ID NO. NOT APPLICABLE	6)	Existing Licence Holder Address: NOT APPLICABLE	
7)	Type of application: NEW OPERATING LICENCE	8)	Operating Licence Number: LKNKZN0127985	
9)	Vehicle Type: MINIBUS	10)	1 X 13 (SEATED) + 0 (STANDING)	
11)	Region: UMKHANYAKUDE			
12.1	22074422074400053407 - KWAMSANE TAXI RANK TO MTUBATUBA TAXI RANK FROM APPROVED TAXI RANK IN MTUBATUBA TO APPROVED TAXI RANK IN KWAMSANE TOWNSHIP FROM MTUBATUBA TAXI RANK, TURN LEFT ON INYATHI ROAD, TURN LEFT ON RIVERVIEW ROAD, THEN TURN RIGHT ON ROAD P237, TURN LEFT ON N2 ROAD PASS FOUR OF US, MKHONZA, EGUGULETHU SUPERMARKET KWAMKHONZA, TURN TO THE TAXI RANK AND RETURN NO RESTRICTION ON PICK UP AND DROP PASSENGERS.			

		<b>transport</b> Department: Transport Province of KwaZulu-Natal		GAZETTE LGKZNG39-2020-JAN REGION: ALL
1)	Application Num	<b>iber:</b> APP0120563	2)	Gazette Number: LGKZNG39-2020-JAN
<b>,</b>	Applicant: PD M ID NO. 55082304 Association: MA		4)	Applicant Address: P O BOX 107 ULUNDI 3865
	Existing Licence ID NO. NOT APP	• Holder: NOT APPLICABLE LICABLE	6)	Existing Licence Holder Address: NOT APPLICABLE
7)	Type of applicat	ion: NEW OPERATING LICENCE	8)	Operating Licence Number: NOTAVAILABLE
9)	Vehicle Type: M	INIBUS	10)	1 X 12 (SEATED) + 0 (STANDING)
11)	Region: ZULULA	ND		
12.1	2206YH11008Z10	0051912 - ULUNDI TO JOHANNESBURG		
	PASSING VOLKE	RUST AND JOIN N3 NORTH AND TURN LEFT INTO VOSLOORU	JS TAXI /ILLIER	DUTH, PROCEED AND JOIN R34 NORTH, JOIN N11 NORTH TO R23 RANK, OFFLOAD AND REJOIN N3 NORTH. JOIN M1 NORTH INTO M2 S STREET AND TURN LEFT INTO WANDERERS STREET, PARK CITY HE SAME ROUTE.
12.2	2206YH21004R10	0051909 - ULUNDI TO DURBAN		
	FROM ULUNDI PLAZA TAXI RANK JOIN PRINCESS MAGOGO ROAD AND JOIN R66, PROCEED LEFT ALONG R66 UNTIL JOINING DOKODWENI RAM PLAZA STRAIGHT INTO N3. PROCEED ALONG N3 UNTIL DURBAN, TURN LEFT INTO ALICE STREET AND OFF-LOAD, TURN RIGHT UMNGENI ROAD (R102) AND TURN RIGHT INTO OSBORNE TAXI RANK (DURBAN STATION) OFF-LOAD AND LOAD, PROCEED WITH STAMFORT HILL ROAD AND TURN RIGHT INTO ARGYLE STREET (M4) NORTH COAST, TURN LEFT INTO UMHLANGA RIDGE INTO N2 NORTH OR PROCEED WITH M4 NORTH AND JOIN N2 NORTH AT BALLITO JUNCTION. RETURN TO ULUNDI PLAZA TAXI RANK USING THE SAME ROUTE.			
12.3	2206YH2206Y410051906 - ULUNDI TO MELMOTH			
	FROM ULUNDI PLAZA TAXI RANK JOIN PRINCESS MAGOGO ROAD AND PROCEED TO KIND DINIZULU HIGHWAY (R66) AND JOIN R34, TURN LEFT TO MELMOTH, TURN LEFT INTO VICTORIA STREET INTO MELMOTH TAXI RANK. RETURN TO ULUNDI PLAZA TAXI RANK USING THE SAME ROUTE.			O KIND DINIZULU HIGHWAY (R66) AND JOIN R34, TURN LEFT TO N TO ULUNDI PLAZA TAXI RANK USING THE SAME ROUTE.
12.4	2206YH2206YH0	0051915 - ULUNDI TO NQUTHU VIA BABANANGO		
	FROM ULUNDI PLAZA TAXI RANK JOIN PRINCESS MAGOGO ROAD AND JOIN R66 SOUTH AND JOIN R68 TO BABANANGO, OFF-LOAD AT BABANANGO TAXI RANK. PROCEED ALONG R68 TO NQUTHU TAXI RANK, OFF-LOAD AND LOAD. RETURN BACK TO ULUNDI PLAZA TAXI RANK USING THE SAME ROUTE.			
12.5	2206YH22076I10	051908 - ULUNDI TO NONGOMA		
	FROM ULUNDI PLAZA TAXI RANK JOIN PRINCESS MAGOGO ROAD AND PROCEED TO KIND DINIZULU HIGHWAY, TURN RIGHT INTO R66 AND PROCEED TO NONGOMA, OFF-LOAD AND LOAD. RETURN TO ULUNDI PLAZA TAXI RANK USING THE SAME ROUTE.			
12.6	2206YH2207EP1	0051913 - ULUNDI TO NKANDLA		
		LAZA TAXI RANK JOIN PRINCESS MAGOGO ROAD AND JOIN KANDLA TAXI RANK, OFF-LOAD AND LOAD. RETURN TO ULU		OUTH AND JOIN R68 NORTH. TURN LEFT INTO NKANDLA ROAD AND AZA TAXI RANK USING THE SAME ROUTE.
12.7	2206YH2207J510	1051907 - ULUNDI TO VRYHEID		
	PROCEED ALON	G THE ROAD INTO VRYHEID AND JOIN CHURCH STREET INT	O VRY	O KIND DINIZULU HIGHWAY (R66). TURN LEFT INTO R34 AND HEID PLAZA TAXI RANK, OFF-LOAD AND LOAD. PROCEED TO URN TO ULUNDI PLAZA TAXI RANK USING THE SAME ROUTE.
12.8	2206YH2207XJ10	0051905 - ULUNDI TO EMPANGENI		
	<b>BIYELA STREET</b>	LAZA TAXI RANK JOIN PRINCESS MAGOGO ROAD AND PRO TO OK TAXI RANK, OFFLOADING AND LOADING , REJOIN R3 IK USING THE SAME ROUTE.	CEED T 4 TO M	O KIND DINIZULU HIGHWAY (R66) AND JOIN R34 AND TURN INTO AXWELL OLD TAXI RANK LOAD AND OFF-LOAD. RETURN TO ULUNDI
12.9	2206YH2209QU1	0051910 - ULUNDI TO MANDINI		
	FROM ULUNDI P GINGINDLOVU, 1 SAME ROUTE.	LAZA TAXI RANK JOIN PRINCESS MAGOGO ROAD AND JOIN FURN RIGHT INTO MANDINI ROAD AND PROCEED TO MANDI	R66, PI NI PLAZ	ROCEED UNTIL JOINING R102 AND TURN RIGHT PASSING A TAXI RANK. RETURN TO ULUNDI PLAZA TAXI RANK USING THE

		<b>transport</b> Department: Transport Province of KwaZulu-Natal		GAZETTE LGKZNG39-2020-JAN REGION: ALL
1)	Application Num	nber: APP0120572	2)	Gazette Number: LGKZNG39-2020-JAN
3)	Applicant: MB D ID NO. 81111255 Association: MA		4)	Applicant Address: PO BOX 922 ULUNDI 3838
5)	Existing Licence ID NO. NOT APP	Benoten Holder: NOT APPLICABLE LICABLE	6)	Existing Licence Holder Address: NOT APPLICABLE
7)	Type of applicat	ion: NEW OPERATING LICENCE	8)	Operating Licence Number: NOTAVAILABLE
9)	Vehicle Type: M	INIBUS	10)	1 X 15 (SEATED) + 0 (STANDING)
11)	Region: ZULULA	ND		
12.1	2206YH11008Z10	0051912 - ULUNDI TO JOHANNESBURG		
	FROM ULUNDI PLAZA TAXI RANK JOIN PRINCESS MAGOGO ROAD AND JOIN R66 SOUTH, PROCEED AND JOIN R34 NORTH, JOIN N11 NORTH TO R23 PASSING VOLKRUST AND JOIN N3 NORTH AND TURN LEFT INTO VOSLOORUS TAXI RANK, OFFLOAD AND REJOIN N3 NORTH. JOIN M1 NORTH INTO M2 EAST TURNING INTO RISSIK STREET PROCEED AND TURN RIGHT INTO DEVILLIERS STREET AND TURN LEFT INTO WANDERERS STREET, PARK CITY TAXI RANK, OFF-LOAD AND LOAD. RETURN TO ULUNDI PLAZA TAXI RANK VSING THE SAME ROUTE.			RANK, OFFLOAD AND REJOIN N3 NORTH. JOIN M1 NORTH INTO M2 S STREET AND TURN LEFT INTO WANDERERS STREET, PARK CITY
12.2	2206YH21004R10	0051909 - ULUNDI TO DURBAN		
	STRAIGHT INTO TURN RIGHT INT ARGYLE STREE	N3. PROCEED ALONG N3 UNTIL DURBAN, TURN LEFT INTO A O OSBORNE TAXI RANK (DURBAN STATION) OFF-LOAD AND	ALICE S LOAD, NTO N2	ROCEED LEFT ALONG R66 UNTIL JOINING DOKODWENI RAM PLAZA TREET AND OFF-LOAD, TURN RIGHT UMNGENI ROAD (R102) AND PROCEED WITH STAMFORT HILL ROAD AND TURN RIGHT INTO NORTH OR PROCEED WITH M4 NORTH AND JOIN N2 NORTH AT TE.
12.3	2206YH2206Y410051906 - ULUNDI TO MELMOTH			
	FROM ULUNDI PLAZA TAXI RANK JOIN PRINCESS MAGOGO ROAD AND PROCEED TO KIND DINIZULU HIGHWAY (R66) AND JOIN R34, TURN LEFT TO MELMOTH, TURN LEFT INTO VICTORIA STREET INTO MELMOTH TAXI RANK. RETURN TO ULUNDI PLAZA TAXI RANK USING THE SAME ROUTE.			
12.4	2206YH2206YH0	0051915 - ULUNDI TO NQUTHU VIA BABANANGO		
	FROM ULUNDI PLAZA TAXI RANK JOIN PRINCESS MAGOGO ROAD AND JOIN R66 SOUTH AND JOIN R68 TO BABANANGO, OFF-LOAD AT BABANANGO TAXI RANK. PROCEED ALONG R68 TO NQUTHU TAXI RANK, OFF-LOAD AND LOAD. RETURN BACK TO ULUNDI PLAZA TAXI RANK USING THE SAME ROUTE.			
12.5	2206YH22076I10	051908 - ULUNDI TO NONGOMA		
	TO NONGOMA, O	OFF-LOAD AND LOAD. RETURN TO ULUNDI PLAZA TAXI RAN		O KIND DINIZULU HIGHWAY, TURN RIGHT INTO R66 AND PROCEED 3 THE SAME ROUTE.
12.6	2206YH2207EP10	0051913 - ULUNDI TO NKANDLA		
	FROM ULUNDI P PROCEED TO N	LAZA TAXI RANK JOIN PRINCESS MAGOGO ROAD AND JOIN KANDLA TAXI RANK, OFF-LOAD AND LOAD. RETURN TO ULL	R66 SC JNDI PL	OUTH AND JOIN R68 NORTH. TURN LEFT INTO NKANDLA ROAD AND AZA TAXI RANK USING THE SAME ROUTE.
12.7		051907 - ULUNDI TO VRYHEID		
	PROCEED ALON	IG THE ROAD INTO VRYHEID AND JOIN CHURCH STREET INT	TO VRY	O KIND DINIZULU HIGHWAY (R66). TURN LEFT INTO R34 AND HEID PLAZA TAXI RANK, OFF-LOAD AND LOAD. PROCEED TO URN TO ULUNDI PLAZA TAXI RANK USING THE SAME ROUTE.
12.8	2206YH2207XJ10	0051905 - ULUNDI TO EMPANGENI		
	BIYELA STREET	LAZA TAXI RANK JOIN PRINCESS MAGOGO ROAD AND PRO TO OK TAXI RANK, OFFLOADING AND LOADING , REJOIN R3 IK USING THE SAME ROUTE.	CEED T 4 TO M	O KIND DINIZULU HIGHWAY (R66) AND JOIN R34 AND TURN INTO AXWELL OLD TAXI RANK LOAD AND OFF-LOAD. RETURN TO ULUNDI
12.9	2206YH2209QU1	0051910 - ULUNDI TO MANDINI		
	FROM ULUNDI P GINGINDLOVU, 1 SAME ROUTE.	LAZA TAXI RANK JOIN PRINCESS MAGOGO ROAD AND JOIN FURN RIGHT INTO MANDINI ROAD AND PROCEED TO MANDI	R66, PI NI PLAZ	ROCEED UNTIL JOINING R102 AND TURN RIGHT PASSING A TAXI RANK. RETURN TO ULUNDI PLAZA TAXI RANK USING THE

		<b>transport</b> Department: Transport Province of KwaZulu-Natal		GAZETTE LGKZNG39-2020-JAN REGION: ALL
1)	Application Num	<b>iber:</b> APP0120575	2)	Gazette Number: LGKZNG39-2020-JAN
<b>,</b>	Applicant: MB D ID NO. 81111255 Association: MA		4)	Applicant Address: PO BOX 922 ULUNDI 3838
	Existing Licence ID NO. NOT APP	• Holder: NOT APPLICABLE LICABLE	6)	Existing Licence Holder Address: NOT APPLICABLE
7)	Type of applicat	ion: NEW OPERATING LICENCE	8)	Operating Licence Number: NOTAVAILABLE
9)	Vehicle Type: M	INIBUS	10)	1 X 13 (SEATED) + 0 (STANDING)
	Region: ZULULA			
12.1	2206YH11008Z10	0051912 - ULUNDI TO JOHANNESBURG		
	PASSING VOLKE EAST TURNING	RUST AND JOIN N3 NORTH AND TURN LEFT INTO VOSLOORU	JS TAXI /ILLIER	DUTH, PROCEED AND JOIN R34 NORTH, JOIN N11 NORTH TO R23 RANK, OFFLOAD AND REJOIN N3 NORTH. JOIN M1 NORTH INTO M2 S STREET AND TURN LEFT INTO WANDERERS STREET, PARK CITY HE SAME ROUTE.
12.2	2206YH21004R10	0051909 - ULUNDI TO DURBAN		
	STRAIGHT INTO TURN RIGHT INT ARGYLE STREET	N3. PROCEED ALONG N3 UNTIL DURBAN, TURN LEFT INTO A O OSBORNE TAXI RANK (DURBAN STATION) OFF-LOAD AND	ALICE S LOAD, NTO N2	ROCEED LEFT ALONG R66 UNTIL JOINING DOKODWENI RAM PLAZA TREET AND OFF-LOAD, TURN RIGHT UMNGENI ROAD (R102) AND PROCEED WITH STAMFORT HILL ROAD AND TURN RIGHT INTO NORTH OR PROCEED WITH M4 NORTH AND JOIN N2 NORTH AT TE.
12.3	2206YH2206Y410	0051906 - ULUNDI TO MELMOTH		
	MELMOTH, TURN	N LEFT INTO VICTORIA STREET INTO MELMOTH TAXI RANK.	CEED T RETUR	O KIND DINIZULU HIGHWAY (R66) AND JOIN R34, TURN LEFT TO N TO ULUNDI PLAZA TAXI RANK USING THE SAME ROUTE.
12.4	2206YH2206YH0	0051915 - ULUNDI TO NQUTHU VIA BABANANGO		
	FROM ULUNDI P TAXI RANK. PRO ROUTE.	LAZA TAXI RANK JOIN PRINCESS MAGOGO ROAD AND JOIN DCEED ALONG R68 TO NQUTHU TAXI RANK, OFF-LOAD AND	R66 SC LOAD.	DUTH AND JOIN R68 TO BABANANGO, OFF-LOAD AT BABANANGO RETURN BACK TO ULUNDI PLAZA TAXI RANK USING THE SAME
12.5	2206YH22076I10	051908 - ULUNDI TO NONGOMA		
	TO NONGOMA, C	DFF-LOAD AND LOAD. RETURN TO ULUNDI PLAZA TAXI RAN		O KIND DINIZULU HIGHWAY, TURN RIGHT INTO R66 AND PROCEED G THE SAME ROUTE.
12.6	2206YH2207EP10	0051913 - ULUNDI TO NKANDLA		
		LAZA TAXI RANK JOIN PRINCESS MAGOGO ROAD AND JOIN KANDLA TAXI RANK, OFF-LOAD AND LOAD. RETURN TO ULU		OUTH AND JOIN R68 NORTH. TURN LEFT INTO NKANDLA ROAD AND AZA TAXI RANK USING THE SAME ROUTE.
12.7	2206YH2207J510	051907 - ULUNDI TO VRYHEID		
	PROCEED ALON	G THE ROAD INTO VRYHEID AND JOIN CHURCH STREET INT	O VRY	O KIND DINIZULU HIGHWAY (R66). TURN LEFT INTO R34 AND HEID PLAZA TAXI RANK, OFF-LOAD AND LOAD. PROCEED TO URN TO ULUNDI PLAZA TAXI RANK USING THE SAME ROUTE.
12.8	2206YH2207XJ10	0051905 - ULUNDI TO EMPANGENI		
	<b>BIYELA STREET</b>	LAZA TAXI RANK JOIN PRINCESS MAGOGO ROAD AND PRO TO OK TAXI RANK, OFFLOADING AND LOADING , REJOIN R3 IK USING THE SAME ROUTE.	CEED T 4 TO M	O KIND DINIZULU HIGHWAY (R66) AND JOIN R34 AND TURN INTO AXWELL OLD TAXI RANK LOAD AND OFF-LOAD. RETURN TO ULUNDI
12.9	2206YH2209QU1	0051910 - ULUNDI TO MANDINI		
	FROM ULUNDI P GINGINDLOVU, 1 SAME ROUTE.	LAZA TAXI RANK JOIN PRINCESS MAGOGO ROAD AND JOIN FURN RIGHT INTO MANDINI ROAD AND PROCEED TO MANDI	R66, PI NI PLAZ	ROCEED UNTIL JOINING R102 AND TURN RIGHT PASSING A TAXI RANK. RETURN TO ULUNDI PLAZA TAXI RANK USING THE

		<b>transport</b> Department: Transport		GAZETTE LGKZNG39-2020-JAN
	SAUSURUNE SAUE	Province of KwaZulu-Natal		REGION: ALL
1)	Application Nun	nber: APP0120579	2)	Gazette Number: LGKZNG39-2020-JAN
3)	Applicant: MS N ID NO. 75050656 Association: MA		4)	Applicant Address: P.O BOX 284 CEZA 3866
5)	Existing Licence ID NO. NOT APF	e Holder: NOT APPLICABLE PLICABLE	6)	Existing Licence Holder Address: NOT APPLICABLE
7)	Type of applicat	tion: NEW OPERATING LICENCE	8)	Operating Licence Number: NOTAVAILABLE
9)	Vehicle Type: M	INIBUS	10)	1 X 15 (SEATED) + 0 (STANDING)
11)	Region: ZULULA	AND		
12.1	2206YH11008Z10	0051912 - ULUNDI TO JOHANNESBURG		
	PASSING VOLKE EAST TURNING	RUST AND JOIN N3 NORTH AND TURN LEFT INTO VOSLOORI	US TAXI VILLIER:	OUTH, PROCEED AND JOIN R34 NORTH, JOIN N11 NORTH TO R23 RANK, OFFLOAD AND REJOIN N3 NORTH. JOIN M1 NORTH INTO M2 S STREET AND TURN LEFT INTO WANDERERS STREET, PARK CITY HE SAME ROUTE.
12.2	2206YH21004R1	0051909 - ULUNDI TO DURBAN		
	STRAIGHT INTO TURN RIGHT INT ARGYLE STREE	N3. PROCEED ALONG N3 UNTIL DURBAN, TURN LEFT INTO TO OSBORNE TAXI RANK (DURBAN STATION) OFF-LOAD ANI	ALICE S D LOAD, INTO N2	ROCEED LEFT ALONG R66 UNTIL JOINING DOKODWENI RAM PLAZA STREET AND OFF-LOAD, TURN RIGHT UMNGENI ROAD (R102) AND PROCEED WITH STAMFORT HILL ROAD AND TURN RIGHT INTO NORTH OR PROCEED WITH M4 NORTH AND JOIN N2 NORTH AT TE.
12.3	2206YH2206Y41	0051906 - ULUNDI TO MELMOTH		
	FROM ULUNDI P MELMOTH, TURI	AZA TAXI RANK JOIN PRINCESS MAGOGO ROAD AND PRO N LEFT INTO VICTORIA STREET INTO MELMOTH TAXI RANK.	CEED T	O KIND DINIZULU HIGHWAY (R66) AND JOIN R34, TURN LEFT TO RN TO ULUNDI PLAZA TAXI RANK USING THE SAME ROUTE.
12.4	2206YH2206YH0	0051915 - ULUNDI TO NQUTHU VIA BABANANGO		
				DUTH AND JOIN R68 TO BABANANGO, OFF-LOAD AT BABANANGO RETURN BACK TO ULUNDI PLAZA TAXI RANK USING THE SAME
12.5	2206YH22076I10	051908 - ULUNDI TO NONGOMA		
		PLAZA TAXI RANK JOIN PRINCESS MAGOGO ROAD AND PRO DFF-LOAD AND LOAD. RETURN TO ULUNDI PLAZA TAXI RAN		O KIND DINIZULU HIGHWAY, TURN RIGHT INTO R66 AND PROCEED G THE SAME ROUTE.
12.6	2206YH2207EP1	0051913 - ULUNDI TO NKANDLA		
		PLAZA TAXI RANK JOIN PRINCESS MAGOGO ROAD AND JOIN KANDLA TAXI RANK, OFF-LOAD AND LOAD. RETURN TO ULU		OUTH AND JOIN R68 NORTH. TURN LEFT INTO NKANDLA ROAD AND AZA TAXI RANK USING THE SAME ROUTE.
12.7	2206YH2207J510	0051907 - ULUNDI TO VRYHEID		
	PROCEED ALON	IG THE ROAD INTO VRYHEID AND JOIN CHURCH STREET IN	TO VRY	O KIND DINIZULU HIGHWAY (R66). TURN LEFT INTO R34 AND HEID PLAZA TAXI RANK, OFF-LOAD AND LOAD. PROCEED TO URN TO ULUNDI PLAZA TAXI RANK USING THE SAME ROUTE.
12.8	2206YH2207XJ10	0051905 - ULUNDI TO EMPANGENI		
	<b>BIYELA STREET</b>	LAZA TAXI RANK JOIN PRINCESS MAGOGO ROAD AND PRO TO OK TAXI RANK, OFFLOADING AND LOADING , REJOIN R IK USING THE SAME ROUTE.	OCEED T 34 TO M	O KIND DINIZULU HIGHWAY (R66) AND JOIN R34 AND TURN INTO AXWELL OLD TAXI RANK LOAD AND OFF-LOAD. RETURN TO ULUNDI
12.9	2206YH2209QU1	0051910 - ULUNDI TO MANDINI		
		LAZA TAXI RANK JOIN PRINCESS MAGOGO ROAD AND JOIN TURN RIGHT INTO MANDINI ROAD AND PROCEED TO MAND		ROCEED UNTIL JOINING R102 AND TURN RIGHT PASSING A TAXI RANK. RETURN TO ULUNDI PLAZA TAXI RANK USING THE

		<b>transport</b> Department: Transport Province of KwaZulu-Natal		GAZETTE LGKZNG39-2020-JAN REGION: ALL
1)	Application Nun	nber: APP0120611	2)	Gazette Number: LGKZNG39-2020-JAN
3)	Applicant: N JU ID NO. 75062150 Association: OV		4)	Applicant Address: 81 MARIANRIDEE DRIVE CAVERSHAM GLEN KWAZULU NATAL 3610
5)	Existing Licence ID NO. NOT APF	e <b>Holder:</b> NOT APPLICABLE LICABLE	6)	Existing Licence Holder Address: NOT APPLICABLE
7)	Type of applicat	ion: NEW OPERATING LICENCE	8)	Operating Licence Number: NOTAVAILABLE
9)	Vehicle Type: M	INIBUS	10)	1 X 13 (SEATED) + 0 (STANDING)
11)	Region: DURBA	N CENTRAL		
12.1	FROM RANK NO INTO BEREA RO INNES ROAD, LE DRIVE. FROM TREMATO	AD SOUTH TURN RIGHT TO ESSENWOOD ROAD, TUR FT NIMMO ROAD THEN BECOMES FERNADALE ROAD	RN RIGHT TO ST D, RIGHT NORTI COSEBANK, BEC	T INTO CANNONGATE ROAD, WESTERN FREEWAY, YIELD LEFT T. THOMAS ROAD, LEFT MUSGRAVE ROAD, PROCEED TO JOIN H RIDGE TURN AROUND AT THE INTERSECTION OF TREMATON COMING EARL HAIG ROAD, TURN RIGHT INTO RIDGE ROAD, TURN D, TURN RIGHT INTO MARKET ROAD AND PROCCEED RANK 45 IN
12.2	FORWARD ROU FROM RANK NO INTO GARDINER TURN LEFT EAR RETURN JOURN FROM TREMADO INTO BEREA RO ORDNANCE RO/	45 IN MARKET ROAD TURN LEFT INTO WEST STREE STREET,RIGHT INTO SMITH STREET ALONG BEREA L HAIG ROAD INTO ROSEBANK ROAD LEFT NORTH R IEY NO.2 DN DRIVE ALONG NORTH RIDGE ROAD RIGHT INTO F AD NORTH,TURN RIGHT INTO CLEAVER ROAD TURN	ROAD, YIELD LE NDGE ROAD TU ROSEBANK AVE LEFT INTO BEF	ITO ALIWAL STREET TURN LEFT INTO PINE STREET TURN LEFT FT INTO TOLLGATE RIGHT INTO SOUTH RIDGE ALONG RIDGE RN AROUND AT TREMATON DRIVE. NUE,BECOME EARL HAIG ROAD RIGHT INTO RIDGE ROAD LEFT REA ROAD,INTO WEST STREET LEFT INTO ALIWAL,LEFT INTO CEED TO RANK 45 MARKERT ROAD TAXI RANK.SUBJECT TO NO
12.3	21004R21004R00 FROM MARKET SOUTH,TURN RI INTO RIDGE RO, FROM TREMATO	0049093 - MARKET ROAD TO TREMATON DRIVE TURN RIGHT INTO WARWICK AVENUE,TURN LEFT IN GHT INTO ESSENWOOD ROAD TURN LEFT INTO ST T AD YIELD LEFT EARL HAIG ROAD INTO ROSEBANK R ON DRIVE ALONG NORTH RIDGE ROAD, RIGHT INTO F	THOMAS ROAD, OAD, LEFT INTO ROSEBANK AVE	TE ROAD JOIN INTO WESTERN FREEWAY YIELD LEFT INTO BEREA TURN RIGHT INTO VAUSE ROAD ALONG OVERPORT DRIVE RIGHT O NORTH RIDGE TURN AROUND AT TREMATON DRIVE. NUE BECOMING EARL HAIG ROAD TURN RIGHT INTO RIDGE ROAD OAD INTO MARKET ROAD AND RANK 45 IN MARKET ROAD.

		<b>transport</b> Department: Transport Province of KwaZulu-Natal		GAZETTE LGKZNG39-2020-JAN REGION: ALL
1)	Application Num	ber: APP0120612	2)	Gazette Number: LGKZNG39-2020-JAN
3)	Applicant: BT M ID NO. 74051755 Association: OV		4)	Applicant Address: 6 WILLMSLOW DRIVE 5 VIEW
5)	Existing Licence ID NO. NOT APP	Holder: NOT APPLICABLE LICABLE	6)	4000 Existing Licence Holder Address: NOT APPLICABLE
7)	Type of applicat	ion: NEW OPERATING LICENCE	8)	Operating Licence Number: NOTAVAILABLE
9)	Vehicle Type: M	NIBUS	10)	1 X 15 (SEATED) + 0 (STANDING)
11)	Region: DURBAI	N CENTRAL		
12.1	FROM RANK NO. INTO BEREA RO. INNES ROAD, LE DRIVE. FROM TREMATC LEFT INTO BERE	AD SOUTH TURN RIGHT TO ESSENWOOD ROAD, TUR FT NIMMO ROAD THEN BECOMES FERNADALE ROAD N DRIVE ALONG NORTH RIDGE ROAD RIGHT INTO RO	N RIGHT TO ST , RIGHT NORTI DSEBANK, BEC	T INTO CANNONGATE ROAD, WESTERN FREEWAY, YIELD LEFT T. THOMAS ROAD, LEFT MUSGRAVE ROAD, PROCEED TO JOIN H RIDGE TURN AROUND AT THE INTERSECTION OF TREMATON OMING EARL HAIG ROAD, TURN RIGHT INTO RIDGE ROAD, TURN D, TURN RIGHT INTO MARKET ROAD AND PROCCEED RANK 45 IN
12.2	FORWARD ROUT FROM RANK NO. INTO GARDINER TURN LEFT EAR RETURN JOURN FROM TREMADO INTO BEREA RO. ORDNANCE ROA	45 IN MARKET ROAD TURN LEFT INTO WEST STREET STREET,RIGHT INTO SMITH STREET ALONG BEREA F LAIG ROAD INTO ROSEBANK ROAD LEFT NORTH RI EY NO.2 IN DRIVE ALONG NORTH RIDGE ROAD RIGHT INTO R( AD NORTH,TURN RIGHT INTO CLEAVER ROAD TURN I	ROAD, YIELD LE DGE ROAD TU OSEBANK AVE LEFT INTO BEF	ITO ALIWAL STREET TURN LEFT INTO PINE STREET TURN LEFT FT INTO TOLLGATE RIGHT INTO SOUTH RIDGE ALONG RIDGE RN AROUND AT TREMATON DRIVE. NUE,BECOME EARL HAIG ROAD RIGHT INTO RIDGE ROAD LEFT REA ROAD,INTO WEST STREET LEFT INTO ALIWAL,LEFT INTO CEED TO RANK 45 MARKERT ROAD TAXI RANK.SUBJECT TO NO
12.3	FROM MARKET SOUTH,TURN RI INTO RIDGE ROA	GHT INTÓ ESSENWOOD ROAD TURN LEFT INTO ST TH ID YIELD LEFT EARL HAIG ROAD INTO ROSEBANK RO N DRIVE ALONG NORTH RIDGE ROAD, RIGHT INTO R	HOMAS ROAD, DAD, LEFT INTC OSEBANK AVE	TE ROAD JOIN INTO WESTERN FREEWAY YIELD LEFT INTO BEREA TURN RIGHT INTO VAUSE ROAD ALONG OVERPORT DRIVE RIGHT NORTH RIDGE TURN AROUND AT TREMATON DRIVE. NUE BECOMING EARL HAIG ROAD TURN RIGHT INTO RIDGE ROAD OAD INTO MARKET ROAD AND RANK 45 IN MARKET ROAD.

	<b>transport</b> Department:         Transport         Province of KwaZulu-Natal		<b>GAZETTE</b> LGKZNG39-2020-JAN REGION: ALL
1)	Application Number: APP0120615	2)	Gazette Number: LGKZNG39-2020-JAN
3)	Applicant: JS NGCOBO ID NO. 7208135494088 Association: ZAKHELE TAXI OWNERS ASSOCIATION	4)	Applicant Address: PO BOX 57176 UMZINTO 4200
5)	Existing Licence Holder: NOT APPLICABLE ID NO. NOT APPLICABLE	6)	Existing Licence Holder Address: NOT APPLICABLE
7)	Type of application: NEW OPERATING LICENCE	8)	Operating Licence Number: NOTAVAILABLE
9)	Vehicle Type: MINIBUS	10)	1 X 0 (SEATED) + 0 (STANDING)
11)	Region: UGU-OGWINI		
12.1	20018A22067A00053170 - KENTERTON TO HIGHFLATS FROM APPROVED TAXI RANK IN KENTERTON, RIGHT INTO AND ALONG I IN REVERSE 20018A22067A00053173 - KENTERTON TO IFAFA GATE	R612, TO HI	GHFLATS TAXI RANK AND RETURN ALONG THE FORWARD ROUTE
	FROM APPROVED TAXI RANK AT KENTERTON ALONG D180, PASS THRO THROUGH ENDLINI EBOVU AND ETIYENI (PICK UP AND SETTING DOWN IS SUBJECT TO CONDITION 5), PROCEED ALON RANK, OFF LOAD, LOAD, AND RETURN ALONG THE FORWARD ROUTE IN	IG D336, TU	
12.3			
	FROM APPROVED TAXI RANK IN KENTERTON D971, RIGHT INTO R612 TO REVERSE FROM APPROVED TAXI RANK AT KENTERTON ALONG D691, INTO R612 T REVERSE	fo umzint(	) TAXI RANK AND RETURN ALONG THE, FORWARD ROUTE IN
	FROM APPROVED TAXI RANK AT KENTERTON ALONG D307, INTO R612 T REVERSE		D TAXI RANK AND RETURN ALONG THE, FORWARD ROUTE IN
12.4	22067A22067A00053169 - KENTERTON TO DURBAN		
	2. FROM APPROVED TAXI RANK AT KENTERTON ALONG ANY OF THE RC AND RETURN TO R612, LEFT INTO THE R102 AND PROCEED TO THE GJ ALONG R102, LEFT INTO D188, RIGHT INTO N2 AND PROCEED DIRECT T MOORE ROAD, RIGHT INTO WARWICK AVENUE AND PROCEED TO RANK RIGHT INTO ALICE STREET, RIGHT INTO MARKET STREET, PROCEED DI	CROOKS H O DURBAN, ( 292/4 OFF	DSPITAL AT SCOTTSBURGH (DROPPING OFF ONLY), PROCEED ALONG THE N2, WHICH BECOMES THE N4 FREEWAY, LEFT INTO WARWICK AVENUE AND RETURN ALONG WARWICK AVENUE,

	<b>transport</b> Department:         Transport         Province of KwaZulu-Natal		GAZETTE LGKZNG39-2020-JAN REGION: ALL
1)	Application Number: APP0120616	2)	Gazette Number: LGKZNG39-2020-JAN
3)	Applicant: ST NDIMANDE ID NO. 7909025521084 Association: ZAKHELE TAXI OWNERS ASSOCIATION	4)	Applicant Address: BOX 11837 BRAEMAR 4202
5)	Existing Licence Holder: NOT APPLICABLE ID NO. NOT APPLICABLE	6)	Existing Licence Holder Address: NOT APPLICABLE
7)	Type of application: NEW OPERATING LICENCE	8)	Operating Licence Number: NOTAVAILABLE
9)	Vehicle Type: MINIBUS	10)	1 X 15 (SEATED) + 0 (STANDING)
11)	Region: UGU-OGWINI		
12.1	20018A22067A00053170 - KENTERTON TO HIGHFLATS		
	FROM APPROVED TAXI RANK IN KENTERTON, RIGHT INTO AND A IN REVERSE	LONG R612, TO HI	GHFLATS TAXI RANK AND RETURN ALONG THE FORWARD ROUTE
12.2	20018A22067A00053173 - KENTERTON TO IFAFA GATE FROM APPROVED TAXI RANK AT KENTERTON ALONG D180, PASS THROUGH ENDLINI EBOVU AND ETIYENI (PICK UP AND SETTING DOWN IS SUBJECT TO CONDITION 5), PROCEEL RANK, OFF LOAD, LOAD, AND RETURN ALONG THE FORWARD RO	D ALONG D336, TU	
12.3	22067A22067A00053166 - KENTERTON TO UMZINTO		
	FROM APPROVED TAXI RANK AT KENTERTON ALONG D595, INTO R612 TO UMZINTO TAXI RANK.	P729, PASSING TH	ROUGH BHOBHOBAO, MPONDO AND SIJAHILI, INTO AND ALONG
	FROM UMZINTO TAXI RANK RETURN TO R612, RIGHT INTO R612, REVERSE	AND RETURN TO P	KENTERTON TAXI RANK ALONG THE FORWARD ROUTE IN
	FROM APPROVED TAXI RANK IN KENTERTON D971, RIGHT INTO FREVERSE	R612 TO UMZINTO	TAXI RANK AND RETURN ALONG THE FORWARD, ROUTE IN
	FROM APPROVED TAXI RANK AT KENTERTON ALONG D691, INTO REVERSE	R612 TO UMZINTO	D TAXI RANK AND RETURN ALONG THE, FORWARD ROUTE IN
	FROM APPROVED TAXI RANK AT KENTERTON ALONG D307, INTO REVERSE	R612 TO UMZINTO	D TAXI RANK AND RETURN ALONG THE, FORWARD ROUTE IN
12.4	22067A22067A00053169 - KENTERTON TO DURBAN		
	2. FROM APPROVED TAXI RANK AT KENTERTON ALONG ANY OF AND RETURN TO R612, LEFT INTO THE R102 AND PROCEED TO T ALONG R102, LEFT INTO D188, RIGHT INTO N2 AND PROCEED DIF MOORE ROAD, RIGHT INTO WARWICK AVENUE AND PROCEED TO RIGHT INTO ALICE STREET, RIGHT INTO MARKET STREET, PROC	HE GJ CROOKS HO RECT TO DURBAN, O RANK 292/4 OFF	DSPITAL AT SCOTTSBURGH (DROPPING OFF ONLY), PROCEED ALONG THE N2, WHICH BECOMES THE N4 FREEWAY, LEFT INTO WARWICK AVENUE AND RETURN ALONG WARWICK AVENUE,

		<b>transport</b> Department: Transport Province of KwaZulu-Natal		<b>GAZETTE</b> LGKZNG39-2020-JAN REGION: ALL
1)	Application Nun	nber: APP0120618	2)	Gazette Number: LGKZNG39-2020-JAN
3)	Applicant: ZJ M ID NO. 73090855 Association: ZA		4)	Applicant Address: 204 WOODRIDGE 176 BLAMEY ROAD MONTCLAR DURBAN 4001
5)	Existing Licence ID NO. NOT APP	e Holder: NOT APPLICABLE PLICABLE	6)	Existing Licence Holder Address: NOT APPLICABLE
7)	Type of applicat	tion: NEW OPERATING LICENCE	8)	Operating Licence Number: NOTAVAILABLE
9)	Vehicle Type: M	INIBUS	10)	1 X 15 (SEATED) + 0 (STANDING)
11)	Region: UGU-O	GWINI		
12.1	20018A22067A00	0053170 - KENTERTON TO HIGHFLATS		
	FROM APPROVE	ED TAXI RANK IN KENTERTON, RIGHT INTO AND ALON	G R612, TO HI	GHFLATS TAXI RANK AND RETURN ALONG THE FORWARD ROUTE
12.2	20018A22067A00	0053173 - KENTERTON TO IFAFA GATE		
	THROUGH ENDL	LINI EBOVU AND ETIYENI (PICK	ONG D336, TU	NE, KWAMVUMBU AND KWA MHLONGO, TURN INTO D336, PASS RN LEFT INTO R612, PROCEED TO IFAFA GATEAPPROVED TAXI
12.3	22067A22067A00	0053166 - KENTERTON TO UMZINTO		
	FROM APPROVE R612 TO UMZIN		9, PASSING TH	ROUGH BHOBHOBAO, MPONDO AND SIJAHILI, INTO AND ALONG
	FROM UMZINTO REVERSE	TAXI RANK RETURN TO R612, RIGHT INTO R612, AND	RETURN TO K	ENTERTON TAXI RANK ALONG THE FORWARD ROUTE IN
	FROM APPROVE REVERSE	ED TAXI RANK IN KENTERTON D971, RIGHT INTO R612	TO UMZINTO	TAXI RANK AND RETURN ALONG THE FORWARD, ROUTE IN
	FROM APPROVE REVERSE	ED TAXI RANK AT KENTERTON ALONG D691, INTO R61	2 TO UMZINTO	) TAXI RANK AND RETURN ALONG THE, FORWARD ROUTE IN
	FROM APPROVE REVERSE	ED TAXI RANK AT KENTERTON ALONG D307, INTO R61	2 TO UMZINTO	) TAXI RANK AND RETURN ALONG THE, FORWARD ROUTE IN
12.4	22067A22067A00	0053169 - KENTERTON TO DURBAN		
	AND RETURN TO ALONG R102, LE MOORE ROAD, I	D R612, LEFT INTO THE R102 AND PROCEED TO THE C FT INTO D188, RIGHT INTO N2 AND PROCEED DIRECT RIGHT INTO WARWICK AVENUE AND PROCEED TO RA	GJ CROOKS HO TO DURBAN, NK 292/4 OFF	JP TO THE R612 TO UMZINTO TAXI RANK (DROPPING OFF ONLY) JSPITAL AT SCOTTSBURGH (DROPPING OFF ONLY), PROCEED ALONG THE N2, WHICH BECOMES THE N4 FREEWAY, LEFT INTO WARWICK AVENUE AND RETURN ALONG WARWICK AVENUE, THE M4, RETURN ALONG THE FORWARD ROUTE IN REVERSE.

	<b>transport</b> Department:         Transport         Province of KwaZulu-Natal		GAZETTE LGKZNG39-2020-JAN REGION: ALL
1)	Application Number: APP0120619	2)	Gazette Number: LGKZNG39-2020-JAN
3)	Applicant: MJ HADEBE ID NO. 5506055795083 Association: ZAKHELE TAXI OWNERS ASSOCIATION	4)	Applicant Address: P O BOX 11837 BRAEMAR 4202
5)	Existing Licence Holder: NOT APPLICABLE ID NO. NOT APPLICABLE	6)	Existing Licence Holder Address: NOT APPLICABLE
7)	Type of application: NEW OPERATING LICENCE	8)	Operating Licence Number: NOTAVAILABLE
9)	Vehicle Type: MINIBUS	10)	1 X 11 (SEATED) + 0 (STANDING)
11)	Region: UGU-OGWINI		
12.1	20018A22067A00053170 - KENTERTON TO HIGHFLATS		
	FROM APPROVED TAXI RANK IN KENTERTON, RIGHT INTO AND A	ALONG R612, TO HI	GHFLATS TAXI RANK AND RETURN ALONG THE FORWARD ROUTE
	20018A22067A00053173 - KENTERTON TO IFAFA GATE FROM APPROVED TAXI RANK AT KENTERTON ALONG D180, PAS: THROUGH ENDLINI EBOVU AND ETIYENI (PICK UP AND SETTING DOWN IS SUBJECT TO CONDITION 5), PROCEE RANK, OFF LOAD, LOAD, AND RETURN ALONG THE FORWARD RO	D ALONG D336, TU	
12.3	22067A22067A00053166 - KENTERTON TO UMZINTO		
	FROM APPROVED TAXI RANK AT KENTERTON ALONG D595, INTO R612 TO UMZINTO TAXI RANK.	) P729, PASSING TI	ROUGH BHOBHOBAO, MPONDO AND SIJAHILI, INTO AND ALONG
	FROM UMZINTO TAXI RANK RETURN TO R612, RIGHT INTO R612, REVERSE	AND RETURN TO P	KENTERTON TAXI RANK ALONG THE FORWARD ROUTE IN
	FROM APPROVED TAXI RANK IN KENTERTON D971, RIGHT INTO REVERSE	R612 TO UMZINTO	TAXI RANK AND RETURN ALONG THE FORWARD, ROUTE IN
	FROM APPROVED TAXI RANK AT KENTERTON ALONG D691, INTO REVERSE	R612 TO UMZINTO	) TAXI RANK AND RETURN ALONG THE, FORWARD ROUTE IN
	FROM APPROVED TAXI RANK AT KENTERTON ALONG D307, INTO REVERSE	R612 TO UMZINT	) TAXI RANK AND RETURN ALONG THE, FORWARD ROUTE IN
12.4	22067A22067A00053169 - KENTERTON TO DURBAN		
	AND RETURN TO R612, LEFT INTO THE R102 AND PROCEED TO 1	THE GJ CROOKS HO RECT TO DURBAN, O RANK 292/4 OFF	ALONG THE N2, WHICH BECOMES THE N4 FREEWAY, LEFT INTO WARWICK AVENUE AND RETURN ALONG WARWICK AVENUE,

	<b>transport</b> Department:         Transport         Province of KwaZulu-Natal		<b>GAZETTE</b> LGKZNG39-2020-JAN REGION: ALL
1)	Application Number: APP0120620	2)	Gazette Number: LGKZNG39-2020-JAN
3)	Applicant: MJ HADEBE ID NO. 5506055795083 Association: ZAKHELE TAXI OWNERS ASSOCIATION	4)	Applicant Address: P O BOX 11837 BRAEMAR 4202
5)	Existing Licence Holder: NOT APPLICABLE ID NO. NOT APPLICABLE	6)	Existing Licence Holder Address: NOT APPLICABLE
7)	Type of application: NEW OPERATING LICENCE	8)	Operating Licence Number: NOTAVAILABLE
9)	Vehicle Type: MINIBUS	10)	1 X 12 (SEATED) + 0 (STANDING)
11)	Region: UGU-OGWINI		
12.1	FROM APPROVED TAXI RANK IN KENTERTON, RIGHT INTO AND ALONG R612, TO HIGHFLATS TAXI RANK AND RETURN ALONG THE FORWARD ROUTE IN REVERSE		
12.3	RANK, OFF LOAD, LOAD, AND RETURN ALONG THE FORWARD ROUTE IN         22067A22067A00053166 - KENTERTON TO UMZINTO         FROM APPROVED TAXI RANK AT KENTERTON ALONG D595, INTO P729,         R612 TO UMZINTO TAXI RANK.         FROM UMZINTO TAXI RANK RETURN TO R612, RIGHT INTO R612, AND R         REVERSE	PASSING TH	
	FROM APPROVED TAXI RANK IN KENTERTON D971, RIGHT INTO R612 TO REVERSE         FROM APPROVED TAXI RANK AT KENTERTON ALONG D691, INTO R612 TO REVERSE         FROM APPROVED TAXI RANK AT KENTERTON ALONG D307, INTO R612 TO REVERSE	TO UMZINTO	TAXI RANK AND RETURN ALONG THE, FORWARD ROUTE IN
12.4	22067A22067A00053169 - KENTERTON TO DURBAN 2. FROM APPROVED TAXI RANK AT KENTERTON ALONG ANY OF THE RO AND RETURN TO R612, LEFT INTO THE R102 AND PROCEED TO THE GJ ALONG R102, LEFT INTO D188, RIGHT INTO N2 AND PROCEED DIRECT T MOORE ROAD, RIGHT INTO WARWICK AVENUE AND PROCEED TO RANK RIGHT INTO ALICE STREET, RIGHT INTO MARKET STREET, PROCEED D	CROOKS HO O DURBAN, < 292/4 OFF	DSPITAL AT SCOTTSBURGH (DROPPING OFF ONLY), PROCEED ALONG THE N2, WHICH BECOMES THE N4 FREEWAY, LEFT INTO WARWICK AVENUE AND RETURN ALONG WARWICK AVENUE,

	trans Departmen Transport Province of			GAZETTE LGKZNG39-2020-JAN REGION: ALL
1)	Application Number: APP0120	0621	2)	Gazette Number: LGKZNG39-2020-JAN
3)	Applicant: P MGENGE ID NO. 5404045433082 Association: ZAKHELE TAXI C	WNERS ASSOCIATION	4)	Applicant Address: PO BOX 525 UMZINTO 4200
5)	Existing Licence Holder: NOT ID NO. NOT APPLICABLE	APPLICABLE	6)	Existing Licence Holder Address: NOT APPLICABLE
7)	Type of application: NEW OPE	ERATING LICENCE	8)	Operating Licence Number: NOTAVAILABLE
9)	Vehicle Type: MINIBUS		, 10)	1 X 15 (SEATED) + 0 (STANDING)
11)	Region: UGU-OGWINI		-,	
12.1	20018A22067A00053170 - KENTE	RTON TO HIGHFLATS		
	FROM APPROVED TAXI RANK IN IN REVERSE	KENTERTON, RIGHT INTO AND	ALONG R612, TO HI	GHFLATS TAXI RANK AND RETURN ALONG THE FORWARD ROUTE
	THROUGH ENDLINI EBOVU AND UP AND SETTING DOWN IS SUB	T KENTERTON ALONG D180, PAS ETIYENI (PICK	D ALONG D336, TU	NE, KWAMVUMBU AND KWA MHLONGO, TURN INTO D336, PASS RN LEFT INTO R612, PROCEED TO IFAFA GATEAPPROVED TAXI
12.3	22067A22067A00053166 - KENTE	RTON TO UMZINTO		
	FROM APPROVED TAXI RANK A R612 TO UMZINTO TAXI RANK.	T KENTERTON ALONG D595, INTO	D P729, PASSING TH	ROUGH BHOBHOBAO, MPONDO AND SIJAHILI, INTO AND ALONG
	FROM UMZINTO TAXI RANK RET REVERSE	FURN TO R612, RIGHT INTO R612,	AND RETURN TO K	ENTERTON TAXI RANK ALONG THE FORWARD ROUTE IN
	FROM APPROVED TAXI RANK IN REVERSE	KENTERTON D971, RIGHT INTO	R612 TO UMZINTO	TAXI RANK AND RETURN ALONG THE FORWARD, ROUTE IN
	FROM APPROVED TAXI RANK A REVERSE	T KENTERTON ALONG D691, INTO	0 R612 TO UMZINTO	) TAXI RANK AND RETURN ALONG THE, FORWARD ROUTE IN
	FROM APPROVED TAXI RANK A REVERSE	T KENTERTON ALONG D307, INTO	0 R612 TO UMZINTO	) TAXI RANK AND RETURN ALONG THE, FORWARD ROUTE IN
12.4	22067A22067A00053169 - KENTE	RTON TO DURBAN		
	AND RETURN TO R612, LEFT IN ALONG R102, LEFT INTO D188, F MOORE ROAD, RIGHT INTO WA	TO THE R102 AND PROCEED TO T RIGHT INTO N2 AND PROCEED DI RWICK AVENUE AND PROCEED T	THE GJ CROOKS HO RECT TO DURBAN, O RANK 292/4 OFF	JP TO THE R612 TO UMZINTO TAXI RANK (DROPPING OFF ONLY) DSPITAL AT SCOTTSBURGH (DROPPING OFF ONLY), PROCEED ALONG THE N2, WHICH BECOMES THE N4 FREEWAY, LEFT INTO WARWICK AVENUE AND RETURN ALONG WARWICK AVENUE, THE M4, RETURN ALONG THE FORWARD ROUTE IN REVERSE.

		transport		GAZETTE	
9		Department:		LGKZNG39-2020-JAN	
4		Transport <b>Province of KwaZulu-Natal</b>		REGION: ALL	
1)	Application Nun	nber: APP0120627	2)	Gazette Number: LGKZNG39-2020-JAN	
3)	Applicant: TG M ID NO. 59101408 Association: ES		4)	Applicant Address: P O BOX 24339 EMPANGENI 3880	
5)	Existing Licence ID NO. 48060657	<b>e Holder:</b> MF MKHWANAZI 717080	6)	Existing Licence Holder Address: DECEASED 1803	
7)	Type of applicat	tion: DECEASED TRANSFER AND NEW OPERATING	8)	Operating Licence Number: LKNKZN018228	
9)	Vehicle Type: M		10)	1 X 15 (SEATED) + 0 (STANDING)	
11)	Region: UTHUN				
12.1		00050647 - ESIKHAWINI TO RICHARDSBAY			
	DOWN THE B10		OSS PA	MDLEBE MPUMA (EAST), INTO MELONI (P106). CARRY STRAIGHT RKWAY), TURN LEFT WEST CENTRAL ARTERIAL CARRY STRAIGHT , RETURN ALONG THE SAME ROUTE.	
12.2	2207YW2207W3	00050648 - ESIKHAWINI TO RICHARDS BAY VIA ALTON			
	2. DEPART ESIKHAWINI RANK, LEFT INTO MTHOMBONI ROAD, RIGHT INTO MDLEBE MPUMA (EAST), INTO MELONI (P106), CARRY ON STRAIGHT DOWN THE B10 (P106), PAST MADLANKALA, TURN RIGHT INTO R34 (JOHN ROSS PARKWAY), TURN RIGHT INTO ALUMINA ALLEE, 100 METRES AWAY FROM THE ROAD, OFF LOADING AT BUS STOP (MARINGINI), RETURN. STRAIGHT ACROSS ALUMINA ALLEE, OFF LOADING AT AMALGAMATED, ENGINE GARAGE, IKHWEZI DEPORT BELL, SHELL GARAGE, ZCBF, DOLLAR DRIVE, TURN RIGHT AND LEFT INTO BULLION BOULEVARD AND TURN LEFT INTO TAXI RANK RICHARDSBAY, AND RETURN ALONG THE SAME ROUTE.				
12.3	2207YW2207XJ0	0050650 - ESIKHAWINI TO EMPANGENI RAIL			
	R34 (JOHN ROS RANK, OFF LOA STREET, THEN I TO EMPANGNI (	S PARKWAY), STRAIGHT INTO TANNER ROAD, OFF LOADING DING THEN TURN INTO MAIN ROAD, TURN LEFT AND RIGHT LEFT INTO LOT 63 TAXI RANK, TURN RIGHT INTO N2 (NGOYA	GRANTI GRANTI X ROAI	N RIGHT INTO TANNER ROAD, TURN LEFT INTO R34, RIGHT INTO	
12.4	2207YW2207XJ0	0050654 - ESIKHAWINI TO EMPANGENI LOT 63			
	PARKWAY), STR		EFT INT	01567, TURN RIGHT INTO N2, LEFT INTO R34 (JOHN ROSS O PRESIDENT SWART AVENUE, OFF LOADING AT CENTRAL PARK, KI RANK EMPANGENI AND RETURN ALONG THE SAME ROUTE.	
12.5	2207YW2207W3	00050655 - ESIKHAWINI (MPEMBENI) TO RICHARDS BAY			
	DEPART ESIKHAWINI TAXI RANK, TURN RIGHT INTO MTHOMBONI ROAD, CARRY STRAIGHT ACROSS MDLEBE MPUMA ROBOTS ALONG D887 TO MPEMBENI (LEXON TEA ROOM), TURN BACK ALONG D887, STRAIGHT DOWN THE B10 (P106), PAST MADLANKALA, TURN RIGHT INTO R34 (JOHN ROS: PARKWAY), TURN LEFT INTO WEST CENTRAL ARTERIAL, CARRY STRAIGHT TO BULLION BOULEVARD, THEN LEFT INTO TAXI CITY RANK RICHARDSBAY, ALONG THE SAME ROUTE.				
12.6	2207YW2207XJ0	0050657 - ESIKHAWINI (PORT DUNFORD) TO EMPANGENI			
	DEPART ESIKHAWINI RANK TO PORT DUNFORD, ALONG D537 TO KWAMOLI TEA ROOM AND TURN BACK ALONG D537, TURN LEFT INTO D1597, STRAIGHT TO MASONGO X ROADS, TURN LEFT INTO MDLEBE MPUMA, RIGHT INTO MELONI (P106), CARRY STRAIGHT DOWNTHE B10 (P106), PAST MADLANKAL, TURN LEFT INTO R34 (JOHN ROSS PARKWAY), TURN LEFT INTO TANNER ROAD, OFFLOADING AT KENTUCKY, POST OFFICE, EMRIC MOTORS, LEFT INTO B-RANK, BACK INTO MAIN ROAD, LEFT AND RIGHT INTO GRANTAM HIGHWAY, TURN RIGHT INTO MAXWELL STREET, THEN LEFT INTO LOT 63 TAXI RANK EMPANGNI, AND RETURN ALONG THE SAME ROUTE.				
12.7	2207YW21004R1	10050659 - ESIKHAWINI TO DURBAN			
	DEPART ESIKHAWINI RANK, CARRY STRAIGHT INTO D1567, TURN LEFT INTO N2 FREEWAY, CARRY ON STRAIGHT AND TURN RIGHT INTO ARGYLE ROAD, TURN LEFT INTO UMGENI ROAD, TURN RIGHT INTO LEOPOLD STREET, OFF LOADING AT DURBAN STATION, CARRY STRAIGHT TO MARKET STREET, OFF LOADING AT BEREA NEW MARKET DURBAN, RETURN ALONG THE SAME ROUTE.				



transport Department: Transport

## GAZETTE

LGKZNG39-2020-JAN

**REGION: ALL** 

12.8 2207YW2207YW00050661 - 1.PASSENGERS MAY BE PICKED UP AND/OR SET DOWN ONLY AT DESIGNATED TAXI RANK OR TAXI STOP, WHICH SHALL EXCLUDE BUS STOPS. 2.ENTRY OR RANKING ON PRIVATE PROPERTY IS NOT PERMITTED WITHOUT WRITTEN PERMISSION OF THE LANDLORD, A COPY OF WHICH MUST BE WRITTEN PERMISSION OF THE LANDLORD, A COPY OF WHICH MOST BE SUPPLIED TO THE BOARD. 3.WITHOUT HAVING ENTERED INTO AN AGREEMENT WITH OTHER OPERATORS ON A COMMON ROUTE, AS CONTEMPLATED BY SECTION 88(2)(B) OF ACT 22 OF 2000, THE PICKING UP OR SETTING DOWN OF PASSENGERS ON SUCH ROUTE IS NOT PERMITTED. A COPY OF SUCH AGREEMENT MUST BE SUPPLIED TO THE BOARD. SUPPLIED TO THE BOARD. 4.AT RANKS, WHETHER ON – STREET OR OFF – STREET, ONLY THE TAXIS THAT CAN BE ACCOMODATED IN THE DEMARCATED AREA MAY OCCUPY THE RANK, EXCESS VEHICLES MUST HOLD ELSEWHERE AT DESIGNATED HOLDING AREAS. 5.RANK PERMITS OR LETTERS OF AUTHORITY MUST BE PRODUCED IN RESPECT OF ALL RANKS IN MUNICIPAL AREAS, IN PARTICULAR MAJOR TOWNS AND CITIES AND IN PARTICULAR INTER-PROVINCIAL DESTINATIONS. 6.THE ALLOCATION OF ANY ROUTE OR PORTION OF A ROUTE IS SUBJECT TO THE CONDITION THAT IT HAS BEEN APPROVED AND ALLOCATED IN GOOD FAITH AND THAT SUCH ROUTE WILL BE INVALID SHOULD IT TRANSPIRE THAT THE ROUTE OR PORTION THEREOF WILL, OR HAS CAUSED CONFLICT DUE TO IT HAVING BEEN APPROVED BASED ON INCORRECT OR FALSE INFORMATION SUPPLIED TO THE BOARD OR AS A RESULT OF AN ERROR. IN SUCH INSTANCE THE OPERATING LICENCE MUST BE RETURNED TO THE BOARD FOR CORRECTION. 7.THE VEHICLE MUST BE COVERED BY MOTOR VEHICLE INSURANCE AS WELL AS PERSONAL LIABILITY INSURANCE DESTINATIONS

		transport		GAZETTE
Q		Department:		LGKZNG39-2020-JAN
4	AND AND A STORE	Transport Province of KwaZulu-Natal		REGION: ALL
1)	Application Num	nber: APP0120630	2)	Gazette Number: LGKZNG39-2020-JAN
3)	Applicant: MB N ID NO. 77070953 Association: ST		4)	Applicant Address: 53 NAGINA GARDENDS 6 RECREATION PINETOWN 3610
5)	Existing Licence ID NO. 74062154	9 Holder: ES NGCOBO 91087	6)	Existing Licence Holder Address: 29 KNIGHT BRIDGE PINETOWN KWA ZULU NATAL KWA-ZULU NATAL 3610
7)	Type of applicat	ion: NORMAL TRANSFER	8)	Operating Licence Number: LGKZN1503000482
9)	Vehicle Type: M	INIBUS	10)	1 X 15 (SEATED) + 0 (STANDING)
11)	Region: DURBA	N WEST		
12.1	2206R62206RK00	0051171 - ST WENDOLINS TO PINETOWN		
	HOSPITAL ROAD LEFT INTO M1 (F RIGHT INTO ALE	D, LEFT INTO MARIANHILL HOSPITAL TAXI RANK AND BACK RICHMOND ROAD) TURN LEFT INTO WESTMEAD ROAD, TUR	NTO HO N RIGHT	ROAD) TURN LEFT INTO ABBOT FRANCIS ROAD, TURN RIGHT INTO SPITAL ROAD, TURN LEFT INTO ABBOT FRANCIS ROAD, TURN INTO CIRCUIT ROAD, TURN RIGHT INTO CLARK ROAD, TURN 6 OLD MAIN ROAD, TURN RIGHT INTO ANDERSON ROAD STRAIGHT
	ROAD), TURN LE HOSPITAL ROAD INTO CIRCUIT RO	EFT INTO ABBOT FRANCIS ROAD, TURN RIGHT INTO HOSPIT ), TURN LEFT INTO ABBOT FRANCIS ROAD, TURN LEFT INTO OAD, TURN RIGHT INTO CLARK ROAD, TURN RIGHT INTO AI RN RIGHT INTO ANDERSON ROAD STRAIGHT INTO ANDERS	AL RÓA D M1 (RIO EXANDI	URN RIGHT INTO INTAKE ROAD, TURN LEFT INTO M1 (RICHMOND D, LEFT INTO MARIANHILL HOSPITAL TAXI RANK AND BACK INTO CHMOND ROAD) TURN LEFT INTO WESTMEAD ROAD, TURN RIGHT ER ROAD, TURN LEFT INTO M1 (RICHMOND ROAD) BECOMING OLD RANK AND BACK TO KLAARWATER TAXI RANK AND ST
	INTO M1 (RICHM RANK AND BACK WESTMEAD ROA (RICHMOND ROA	IOND ROAD), TURN LEFT INTO ABBOT FRANCIS ROAD, TUR K INTO HOSPITAL ROAD, TURN LEFT INTO ABBOT FRANCIS AD, TURN RIGHT INTO CIRCUIT ROAD, TURN RIGHT INTO CL	N RIGHT ROAD, T ARK RO SON RO	ROAD TO LUGANDA, TURN LEFT INTO INTAKE ROAD, TURN LEFT INTO HOSPITAL ROAD, LEFT INTO MARIANHILL HOSPITAL TAXI URN LEFT INTO M1 (RICHMOND ROAD) TURN LEFT INTO AD, TURN RIGHT INTO ALEXANDER ROAD, TURN LEFT INTO M1 AD STRAIGHT INTO ANDERSON TAXI RANK AND BACK INTO
	TURN LEFT INTO HOSPITAL TAXI I INTO WESTMEAI M1 (RICHMOND	D M1 (RICHMOND ROAD) TURN LEFT INTO ABBOT FRANCIS I RANK AND BACK INTO HOSPITAL ROAD, TURN LEFT INTO A D ROAD, TURN RIGHT INTO CIRCUIT ROAD, TURN RIGHT IN ROAD) BECOMING OLD MAIN ROAD.	ROAD, T BBOT FF	RN RIGHT TO THORNTREE AVENUE JOINING SAVANNA DRIVE, URN RIGHT INTO HOSPITAL ROAD, LEFT INTO MARIANHILL RANCIS ROAD, TURN LEFT INTO M1 (RICHMOND ROAD) TURN LEFT IK ROAD, TURN RIGHT INTO ALEXANDER ROAD, TURN LEFT INTO
12.2	2206R621004R00	0048151 - ST WENDOLINS - DURBAN VIA JACOBS		
	TURN RIGHT INT QUALITY STREE STREET, TURN F	O M1 (HIGGINSON HIGHWAY), TURN LEFT INTO SOUTH CO. T, TURN LEFT INTO BALFOUR ROAD INTO JACOBS ROAD, T RIGHT INTO WARWICK AVENUE TAXI RANK NO.107 WARWIC	AST ROA	RN RIGHT INTO THORNTREE AVENUE JOINING SAVANNA DRIVE, D (R102) TURN LEFT INTO BARRIER LANE, TURN LEFT INTO HT INTO M4 PROCEED TO DURBAN, TURN LEFT INTO SMITH JE AND RETURN TO ST WENDOLINS TAXI RANK.
12.3	2206R62209WC0	0048152 - ST WENDOLINS TO ISIPINGO		
	TURN RIGHT INT		AST ROA	RN RIGHT INTO THORNTREE AVENUE JOINING SAVANNA DRIVE, D (R102) TURN LEFT INTO PRINCE MCWAYIZENI DRIVE, LEFT INTO WELBEDATCH WEST AND ST WENDOLINS TAXI RANK.
12.4	2206R621004R00	0048150 - ST WENDOLINS TO DURBAN		
				ND ROAD) TURN RIGHT INTO N3 TURN LEFT INTO OLD DUCHT LISH MARKET, RIGHT INTO WARWICK AVENUE RANK NO.107 AND
	TURN LEFT INTO STREET, TURN L	OLD DUTCH ROAD, JOINING ALICE STREET TURN RIGHT I	NTO SOL	R, TURN LEFT INTO M1 (RICHMOND ROAD) TURN RIGHT INTO N3 DIERS WAY, RIGHT INTO PINE STREET, TURN RIGHT INTO RUSSEL ROAD TO ENGLISH MARKET, RIGHT INTO WARWICK AVENUE
	RIGHT INTO N3,		, RIGHT	TO LUGANDA, TURN LEFT INTO INTAKE ROAD, TURN LEFT M1 TURN SERVICE ROAD BEHIND ENGLISH MARKET, TURN LEFT INTO WENDOLINS TAXI RANK.
	SAVANNA DRIVE	E, TURN RIGHT INTO M1, TURN LEFT INTO HANS DETTMAN H O STAPLETON ROAD, TURN RIGHT M13, TURN LEFT INTO N BEHIND ENGLISH MARKET, RIGHT INTO WARWICK AVENUE	HIGHWA' 13, TURN	TO LUGANDA TURN RIGHT INTO THORNTREE AVENUE JOINING Y (M34) INTO LIMPUS ROAD, LEFT INTO (M5) UNDERWOOD ROAD, LEFT INTO OLD DUTCH ROAD, RIGHT MARKET ROAD, RIGHT INK NO.107 AND BACK TO WELBEDATCH WEST AND ST

		<b>transport</b> Department: Transport Province of KwaZulu-Natal		GAZETTE LGKZNG39-2020-JAN REGION: ALL
1)	Application Nun	nber: APP0120635	2)	Gazette Number: LGKZNG39-2020-JAN
3)	Applicant: IV NT ID NO. 65123154 Association: SY		4)	Applicant Address: P.O. BOX55667 HAMMERSDALE 3700
5)	Existing Licence ID NO. 59052350	e Holder: ARVIN CHANAR 001083	6)	Existing Licence Holder Address: FLAT 34 SANDAN 576 BRICKFIELD ROAD OVERPORT 4091
7)	Type of applicat	ion: NORMAL TRANSFER	8)	Operating Licence Number: LGKZN1303001488
9)	Vehicle Type: M	INIBUS	10)	1 X 15 (SEATED) + 0 (STANDING)
11)	Region: DURBA	N CENTRAL		
12.1	DURBAN TO SYI FROM APPROVE LEOPOLD STREL JESUS DOME CI STANLEY COPLI SUPPLY ROAD L TURNING RIGHT THE STARTING I ABREY ROAD, IN EASTBOUND, AL LEFT INTO FIELI RANK 53A. NB: F	ET, INTO MARKET ROAD, RIGHT INTO SMITH STREET, R WAY (N3), WESTBOUND, ALONG N3, LEFT INTO BRICK FIRSTIAN CENTRE, TURNING RIGHT INTO WATERFALL F EY DRIVE, TURNING LEFT INTO ALPINE ROAD, PROCEE INTO ELECTRON ROAD, INTO ROYAL PALM, RIGHT 'INTO STANLEY COPLEY DRIVE, TO THE END POINT ON POINT ON STANLEY COPLEY DRIVE, OUTSIDE KING GEO TO SPARKS ROAD, TURNING RIGHT INTO RANDLES RO ONG THE N3, INTO OLD DUTCH ROAD INTO ALICE STRI O STREET, RIGHT INTO PRINCE EDWARD STREET, RIGH	RIGHT INTO W IELD ROAD C ROAD, PROCI D ALONG ALF INTO INTERS STANLEY C ORGE HOSPI DAD, LEFT AL EET, RIGHT II 1T INTO SOLE THE TAXI ST	AT INTO PINE STREET, RIGHT INTO RUSSEL STREET, LEFT INTO /ARWICK AVENUE, LEFT INTO CONNONGATE ROAD, INTO OFF-RAMP, INTO GARTH ROAD, ALONG GARTH ROAD PASSING EED STRAIGHT INTO RANDLES ROAD, TURNING RIGHT INTO PINE INTO INTERSITE AVENUE, THEN LEFT INTO ILALA ROAD, INTO SITE AVENUE, INTO ALPINE ROAD PROCEED ALONG ALPINE OPLEY DRIVE, NEAR KING GEORGE HOSPITAL'S MAIN GATE, FROM TAL, PROCEED STRAIGHT INTO RIPPON ROAD, TURN LEFT INTO ONG RANDLES ROAD INTO WESTERN FREEWAY (N3), NTO GREY STREET, TURNING LEFT INTO COMMERCIAL ROAD, DIERS WAY AND PROCEED TO THE END POINT ON SOLDIERS WAY, 'OPS PROVIDED AND AUTHORISED BY THE MUNICIPALITY.

No. 2163 159

Legend memory     Tempory	*		transport		GAZETTE
1         Applicant Number: APP202040         2)         Gazette Number: APP202040           3         Applicant Num Mikr/JE         Applicant Address:         DV           3         Applicant Num Mikr/JE         Applicant Address:         DV           3         Applicant Num Mikr/JE         Applicant Address:         DV           4         Applicant Address:         DV         DV           5         Existing Licence Holder: NOT APPLICABLE         0         Existing Licence Holder Address:           7         Type of application: NEW OPERATING LICENCE         8)         Operating Licence Number: NOTAVAILABLE           9)         Vehicd Type: MINIBUS         10         1 X 15 (SEATED) + 0 (STANDING)           11         Toppe of application: NEW OPERATING LICENCE         8)         Operating Licence Number: NOTAVAILABLE           9)         Vehicd Type: MINIBUS         10         1 X 15 (SEATED) + 0 (STANDING)           121         Toolder Address:         10         1 X 15 (SEATED) + 0 (STANDING)           121         Toolder Address         10         1 X 15 (SEATED) + 0 (STANDING)           121         Toolder Address         10         1 X 15 (SEATED) + 0 (STANDING)           121         Toolder Address         10         1 X 15 (SEATED) + 0 (STANDING)	1		Transport		LGKZNG39-2020-JAN
<ul> <li>Applicant: MM_RHIZE</li> <li>Applicant: M_MRHIZE</li> <li>BO, ROYGOBOZOB</li> <li>BO, ROYGOBOZOB</li> <li>Existing Licance Holder: NOT APPLICABLE</li> <li>Type of application: NEW OPERATING LICENCE</li> <li>Yenicit Type: MINIBUS</li> <li>10</li> <li>Not APPLICABLE</li> <li>Coperating Licence Holder: NOT AVAILABLE</li> <li>Type of application: NEW OPERATING LICENCE</li> <li>I X 15 (SEATED) + 0 (STANDING)</li> <li>Region: DURBAN CENTRAL</li> <li>I 2004R2/1004R004722 - CATO MANOR TO DURBAN</li> <li>ROUTE Z</li> <li>MWARD JOURBAR ROAD, ALONE DURBAN ROAD, REWT INTO WICHING AN CRAD. LET' INTO BELLAR ROAD. REWT INTO JANUMUT</li> <li>HOM RAMK NO: 70 DURBAR ROAD, ALONE DURBAN ROAD, REWT INTO WICHING AN CRAD. LET' INTO BELLAR ROAD. REWT INTO JANUMUT</li> <li>HOM RAMK NO: 70 DURBAR ROAD, ALONE DURBAN ROAD, REWT INTO WICHING AN CRAD. LET' INTO BELLAR ROAD. REWT INTO JANUMUT</li> <li>HOM RAMK NO: 70 DURBAR ROAD, ALONE DURBAN ROAD, LET' INTO BELLAR ROAD. REWT INTO JANUMUT</li> <li>HOM RAMK NO: 70 DURBAR ROAD, ALONE DURBAN ROAD, LET' INTO BOTANIC GARDENS ROAD, LET' INTO BELLAR ROAD. REWT INTO JANUMUT</li> <li>HOM WICH YET INTO SINCE AND ROAD ALONE DURBAN ROAD, LET' INTO WICH REWTERRE REWT INSUE AND PROCEER ROAD. SOUTH. INTO WICH STREET CFT HERE UP DO TO NOT CANNOK AT THE RULE INTO AND REPERT AND AND PROCEER ROAD. SOUTH. RIGHT INTO AND REWT IN</li></ul>		ALISTITUTE SAUR	Province of KwaZulu-Natal		REGION: ALL
ID       NO. 8327069027091       P G BOX 3546         Association: CATOR-MANOR TXXI ASSOCIATION       DURBAN         Statisting Licence Holder: NOT APPLICABLE       DURBAN         Statisting Licence Holder: NOT APPLICABLE       Bitting Licence Holder Address:         NOT APPLICABLE       DINO. NOT APPLICABLE         Type of application: NEW OPERATING LICENCE       B)         Operating Licence Holder Address:       NOT APPLICABLE         Type of application: NEW OPERATING LICENCE       B)         OURBAN CENTRAL       10)       1 X 15 (SEATED) + 0 (STANDING)         11       Region: DURBAN CENTRAL       10)       1 X 15 (SEATED) + 0 (STANDING)         121       21004R21004R0001727 - CATO MANOR TO DURBAN (NCTORIA STREET TAXI STOP)       FOOM RANK NO. 70 (DURBAR ROAD) CATO MANOR TO DURBAN (NCTORIA STREET TAXI STOP)         FGOM RANK NO. 70 (DURBAR ROAD) CATO MANOR TO DURBAN ROAD, ROAT INTO WRITE MTO STATEMENT TO LEXENSTRET TAXI STOP)       FOOM RANK NO. 70 (DURBAR ROAD) CATO MANOR TO DURBAN ROAD, ROAT INTO WRITE TAXI STOP)         FGOM RANK NO. 70 (DURBAR ROAD) CATO MANOR TO DURBAN ROAD, ROAT INTO WRITE TAXI STOP)       FOOM ROAD, ROAD, RET TIVO AND BRIDERIES TO ROAD, LETT INTO AND ROAD ROAD, ROAD ROAD ROAD ROAD ROAD ROAD ROAD ROAD	1)	Application Nun	nber: APP0120640	2)	Gazette Number: LGKZNG39-2020-JAN
5)         Existing Licence Holder: NOT APPLICABLE         6)         Existing Licence Holder: NOT APPLICABLE           10         NO. NOT APPLICABLE         10         Deprinting Licence Number: NOTAVALLABLE           10         Vehice Type: MINISUS         10)         1 X 15 (SEATED) + 0 (STANDING)           11         Region: DURBAN CENTRAL         10)         1 X 15 (SEATED) + 0 (STANDING)           121         21004R21004R0047727 - CATO MANOR TO DURBAN         ROUTE 2           NMARD JOURBAY         NAMED JOURBAY         ROUTE 2           NMARD JOURBAY         NOT ON DURBAR ROAD, ALONG DURBAN ROAD, ROHT INTO WIGGINS ROAD, LEFT INTO BELLINR ROAD, RIGHT INTO AN OFF-AMAPT BEREA ROAD NOTH, RIGHT INTO DOTANIC GARDENS ROAD, LEFT INTO BELLINR ROAD, RIGHT INTO AN OFF-AMAPT BEREA ROAD NOTH, RIGHT INTO DOTANIC GARDENS ROAD, LEFT INTO BEREA ROAD SOUTH, INTO BERE ROAD NOTH, NO BERE ROAD NOTH, NO BERE ROAD NOTO NO UNBAR ROAD ALONG DURBAR ROAD, LEFT INTO BOTANIC GARDENS ROAD, LEFT INTO BELLINR ROAD INTO NEET STREET C RIGHT INTO VICTORIA STREET C RIGHT INTO VICTORIA STREET C RIGHT INTO VICTORIA STREET RIGHT INTO VICTORIA STREET C RIGHT INTO VICTORIA STREET C RIGHT INTO AUGUST AND RIGHT INTO VICTORIA STREET C RIGHT INTO AUGUST AND RIGHT INTO VICTORIA STREET RIGHT INTO AUGUST AND RIGHT IN	<b>'</b>	ID NO. 83070606	627081	4)	P O BOX 3546 DURBAN KWA-ZULU NATAL
<ul> <li>9) Vehicle Type: MINIBUS</li> <li>10) 1 X 15 (SEATED) + 0 (STANDING)</li> <li>12.1 Z105(SEATED) + 0 (STANDING)</li> <li>12.2 Z100470047727 - CATO MANOR TO DURBAN</li> <li>12.1 Z100470047727 - CATO MANOR TO DURBAN</li> <li>12.1 Z101472100470047727 - CATO MANOR TO DURBAN</li> <li>12.1 Z101472100470047727 - CATO MANOR TO DURBAN ROAD, RIGHT INTO WIGGINS ROAD, LEFT INTO BANK NO. 70 (DURBAR ROAD, CATO MANOR TO DURBAN ROAD, RIGHT INTO WIGGINS ROAD, LEFT INTO SANDAR MAY NO 70 ON DURBAR ROAD, ACONC DURBAN ROAD, RIGHT INTO MICRIS ROAD, LEFT INTO SANDAR PTO THE WESTERN FREEWAY INSI EASTROUND, HIGHWATULEFT INTO SANDAR THE CARD. RIGHT INTO A UNAWAY DI TO THE WESTERN FREEWAY INSI EASTROUND. HIGHWATULEFT INTO SANDAR THE CARD. RIGHT INTO A UNAWAY CAY AVENUE (ALONG WARD'I ESTRADLE) LEFT INTO SANDAR WARD TO THE WESTERN FREEWAY INSI EASTROUND. HIGHWATULEFT INTO BARCHARD AND ALONG DURBAR ROAD, LEFT INTO BOOTH ROAD, LEFT INTO BEREA ROAD SOUTH. INTO BEREA ROAD SOUTH. INTO BEREA ROAD ALONG DURBAR ROAD, LEFT INTO BOOTH ROAD INTO FRANCOIS ROAD, LEFT INTO MARVICK AVENUE (ALONG WARD'I EASTREET) TO THE END OF POINT ON STREET TO THE END POINT ON USTREET ROAD. HIGH INTO WIGHT INTO WEST STREET OF INTO BEREA ROAD SOUTH AND WEST STREET OF THE WESTERN FREWAY INSI FARM.</li> <li>12.2 Z100472017200470047735 - DURBAN METRO TO DURBAN ROAD, LEFT INTO BARDAR DAR INTO WIGHN STREET TO THE WARD'I THITO WEST STREET OF AND THE WARD POSTE SOLDIERS WAY BUS FAMK.</li> <li>12.2 Z100472017200470047735 - DURBAN METRO TO DURBAN METRO</li> <li>12.2 Z1004721047004704735 - DURBAN METRO TO BURBAR ROAD, LEFT INTO ANO PAWP TO THE WESTERN FREEWAY (NS) EASTREUT HITO ANO RAMP TO THE WESTERN FREEWAY (NS) EASTREUT HITO ANO RAMP TO THE WESTERN FREEWAY (NS) EASTREUT HITO ANO RAMP TO THE WESTERN FREEWAY (NS) EASTREUT HITO ANO RAMP TO THE WESTERN FREEWAY (NS) EASTREUT FINTO ANO RAMP TO THE WESTERN FREEWAY (NS) EASTREET ROAD, R</li></ul>				6)	Existing Licence Holder Address:
<ul> <li>11) Region: DURBAN CENTRAL</li> <li>12.1 21004R21004R0047727 - CATO MANOR TO DURBAN</li> <li>12.1 21004R21004R0047727 - CATO MANOR TO DURBAN</li> <li>12.1 21004R21004R0047727 - CATO MANOR TO DURBAN (VICTORIA STREET TAXI STOP)</li> <li>12.1 FROM FANK NO. 70 DURBAR ROAD) CATO MANOR TO DURBAN (VICTORIA STREET TAXI STOP)</li> <li>12.2 REVEAL AND TO DURBAR ROAD) CATO MANOR TO DURBAN ROAD, LEFT INTO BRUCKFELD ROAD, LEFT INTO CANONGATE ROAD LOAD INTO FRANCOIS ROAD, LEFT INTO FRANCOIS ROAD, LEFT INTO FRANCOIS ROAD, LEFT INTO FRANCOIS ROAD, LEFT INTO BRUCKFELD ROAD INTO WEST STREET OF THE CAN RUNKTO AND ROAD ROAD INTO FRANCOIS ROAD, LEFT INTO BRUCKFELD FORDER LANG WARNING AVEN LEFT INTO CANONGATE ROAD AND PROCEED TO CANONGATE ROAD UNT TAXI RANK() CRIGHT INTO WEST STREET</li> <li>12.2 21004R21004R00047783 - DURBAN METRO TO DURBAN METRO</li> <li>12.2 21004R21004R00047783 - DURBAN METRO TO DURBAN METRO</li> <li>13.2 21004R21004R00047783 - DURBAN ROAD, LEFT INTO RANDERS ROAD, LEFT INTO BRUCKFELD ROAD, LEFT INTO AND RANK ROAD (ATO MANOR THO SURGAR ROAD) CATO MANOR</li> <li>14.2 21004R21004R00047783 - DURBAN ROAD, ALONG DUNBAN ROAD, RIGHT INTO WIGGINS ROAD, LEFT INTO AND RANK ROAD, ALONG DURBAR ROAD, ALONG DURBAR ROAD, LEFT INTO AND RANK ROAD (ATO MANOR HINTO LODOLOG AND AND RANK ROAD (ATO MANOR HINTO CINDERS ROAD, LEFT INTO CANONGATE ROAD SOUTH TAXI RANK (RET INTO AND AND RANK ROAD (ATO MANOR HINTO CINDERS ROAD, LEFT INTO CANONGA</li></ul>	7)	Type of applicat	ion: NEW OPERATING LICENCE	8)	Operating Licence Number: NOTAVAILABLE
<ul> <li>12.1 ZIOOR21004R00047727 - CATO MANOR TO DURBAN</li> <li>ROUTE 2</li> <li>INWARD JOURNEY</li> <li>FROM RANK NO. 70 (DURBAR ROAD) CATO MANOR TO DURBAN (VICTORIA STREET TAXI STOP)</li> <li>FROM RANK NO. 70 (DURBAR ROAD) LATIO MANOR TO DURBAN (VICTORIA STREET TAXI STOP)</li> <li>FROM RANK NO. 70 (DURBAR ROAD) LETT NTO A NORDLES ROAD, LETT INTO A MORDLES ROAD, LETT INTO A MORD POINT ON VICTORIA STREET TO THE VESTERN FREEWAY (N3), EASTBOUND, THE N3, LETT INTO A MORTLES ROAD, LETT INTO MORDLES ROAD, LETT INTO VICTORIA STREET TO THE UND ELLAR ROAD SUTH, KINTO ELLAR ROAD SUTH, KINTO ELLAR ROAD SUTH, KINTO ELLAR ROAD SUTH, KINTO ELLAR ROAD, SUTH KINTO MORDE ROAD, LETT INTO MORTLES ROAD, LETT INTO A MORTLES ROAD, LETT INTO MORTLES ROAD, LETT INTO MORTLES ROAD, LETT INTO MORT</li></ul>	9)	Vehicle Type: M	INIBUS	10)	1 X 15 (SEATED) + 0 (STANDING)
ROUTE 2 INVARED JOURNEY FROM RANK NO. 70 (DURBAR ROAD) CATO MANOR TO DURBAN (VICTORIA STREET TAXI STOP) FROM RANK NO. 70 (ON DURBAR ROAD) LOT DURBAN ROAD, RIGHT INTO WIGGINS ROAD, LEFT INTO BELLAIR ROAD, RIGHT INTO JAN SMUT HIGHWAY. LEFT INTO BRICKFIELD ROAD, LET INTO RANDLES ROAD, LEFT INTO AN ONRAMP TO THE VESTEEN PREEWAY INJ, EASTBOUND, ROAD, INTO WEST ISTRET LEFT INTO DIELD STREET INTO QUEENS STREET RIGHT INTO VICTORIA STREET TO THE END OF POINT ON STREET OPPOSITE SOLDIERS' WAY BUS RANK. ALITEMATTE: ROUTE AND THO WEST ISTRET OF IDEL STREET INTO QUEENS STREET RIGHT INTO VICTORIA STREET TO THE END OF POINT ON STREET OPPOSITE SOLDIERS' WAY BUS RANK. ALITEMATTE: ROUTE AND THO WEST ISTRET OF INTO GALE STREET RIGHT INTO MOOPE ROAD, LEFT INTO WARWICK AVENUE (ALONG WARWICK AVENUE LEFT INTO CANONGATE ROAD AND PROCEED TO CANONGATE SOUTH TAXI RANK) OR (RICHT INTO WEST STREET). IEFT INTO CANONGATE ROAD AND PROCEED TO CANONGATE SOUTH TAXI RANK, OR (RICHT INTO WEST STREET). IEFT INTO CANONGATE ROAD AND PROCEED TO CANONGATE SOUTH TAXI RANK, OR (RICHT INTO WEST STREET) INTO QUEEN STREET, ORH INTO VICTORIA STREET TO THE END POINT ON VICTORIA STREET OPPOSITE SOLDIERS WAY BUS RANK. RESTRICTED FROM PICKING UP ALONG BEREA ROAD SOUTH AND WEST STREET INTO QUEEN STREET, RICHT INTO VICTORIA STREET TO THE END POINT ON VICTORIA STREET OPPOSITE SOLDIERS WAY BUS RANK. RESTRICTED FROM PICKING UP ALONG BEREA ROAD SOUTH AND WEST STREET INTO QUEEN STREET, RICHT INTO MARK ROAD, CATO MANOR TO DURBAN (CANONGATE SOUTH TAXI RANK) RESTRICTED FROM PICKING AND AND PROCEED TO THE ROAD PICKING NO PADALTER TO THE READ PICKING NO PADALTER TO THE ROAD PICKING NO PADALTER TO THE READ RIGHT INTO JAN SMUT HIGWAY. LEFT INTO MORPH ROAD, LEFT INTO ANORT IN TO VICTORIA STREET TO THE ROAD, RIGHT INTO JAN SMUT HIGWAY. LEFT ROM DARAR ROAD, CATO MANOR TO DURBAN ROAD, LEFT INTO AN OFF-RAMP TO BRICKFIEL ROAD, LEFT INTO JANONT IN HIGWAY. RETURN JOURNEY RETURN JOU	11)	Region: DURBA	N CENTRAL		
<ul> <li>INWARD JOURNEY</li> <li>FROM RAWK NO. 70 (DURBAR ROAD) CATO MANOR TO DURBAN (VICTORIA STREET TAXI STOP)</li> <li>FROM RAWK NO. 70 ON DURBAR ROAD, ALONG DUNBAR ROAD, RIGHT INTO WIGGINS ROAD, LEFT INTO BELLAR ROAD. RIGHT INTO JAN SMUT HIGHWAY. LEFT INTO AN OFF-AWP T ESCREA ROAD NOTH, RIGHT INTO WIGGINS ROAD, LEFT INTO BELLAR ROAD. RIGHT INTO JAN SMUT HIGHWAY. LEFT INTO AN OFF-AWP T ESCREA ROAD NOTH, RIGHT INTO QUEENS STREET RIGHT INTO VICTORIA STREET TO THE END OF POINT OUT STREET OPPOSITE SOLDERS' WY BUS NAMK.</li> <li>ALTERNATIVE - ROUTE</li> <li>ALTERNATIVE - ROUTE</li> <li>ALTERNATIVE - ROUTE</li> <li>RIGHWIST STREET LEFT INTO FILD STREET LEFT INTO DUDENS STREET RIGHT INTO VICTORIA STREET TO THE END OF POINT ON VISITEET</li> <li>STREET ON DUDBAR ROAD ALONG DUNBAR ROAD, LEFT INTO BOOTH ROAD INTO FRANCOIS ROAD, LEFT INTO WARING'S MEETI INTO AURINO VIEST STREET ON INTO CALE STREET, RIGHT INTO VICTORIA STREET ON MANY STREET INTO MOBIL O ROAD (RIGH BEREA ROAD INTO WEST STREET ON INTO CALE STREET, RIGHT INTO WIGGINS ROAD, LEFT INTO MANY STREET INTO MUBIL O ROAD (RIGH BEREA ROAD INTO WEST STREET ON INTO CALE STREET, RIGHT INTO MUCOTRIA STREET OPPOSITE SOLDIERS WARING'S MEETI INTO QUEEN STREET, RIGHT INTO VICTORIA STREET TO THE END POINT ON VICTORIA STREET OPPOSITE SOLDIERS WAY BUS RAMK.</li> <li>RESTRICTED FROM PICKING UP ALONG BEREA ROAD SOUTH AND WEST STREET</li> <li>12.2.1004F21004R00047783 - DURBAN METRO TO DURBAN METRO</li> <li>NUTO CHUEN STREET, LEFT INTO A NORTH INTO WIGGINS ROAD, LEFT INTO BELLAR ROAD, RIGHT INTO JAN SMUT HIGHWAY. LEFT INTO DIREAR ROAD, LEFT INTO RANDELES ROAD LEFT INTO A NORTH ALONG ARE SOUTH TAXI RANK.</li> <li>RETURN JOURNEY</li> <li>ROM RANK NO.70 (DUNBAR ROAD, LEFT INTO AN ONE REARPT O THE WESTERN FREEWAY (NS). ESTROHOD RUCKEED TO THE WAS UNTRY MANY LEFT INTO AN ONE REARPT TO HEICKEED ROAD, LEFT INTO AND AND R.</li> <li>RETURN JOURNEY</li> <li>ROM RANK NO.70 ON DUNBAR ROAD, LEFT INTO AN ONE REARPT TO HEICKEED ROAD, LEF</li></ul>	12.1	21004R21004R00	047727 - CATO MANOR TO DURBAN		
FROM RANK NO. 70 (DURBAR ROAD) CATO MANOR TO DURBAN (VICTORIA STREET TAXI STOP)           FROM RANK NO. 70 (ON DURBAR ROAD). ALONG DURBAR ROAD, RIGHT INTO WIGGINS ROAD). LEFT INTO SELFAR ROAD DIGTT INTO AUGENS ROAD. LEFT INTO BETER ROAD SOUTH. INTO BEER ROAD NORTH. RIGHT INTO GETANIC GOLDENS ROAD. LEFT INTO BEER ROAD SOUTH. INTO BEER ROAD SOUTH. INTO BEER ROAD SOUTH. INTO BEER ROAD SOUTH. INTO BEER ROAD. LEFT INTO BEER ROAD. SOUTH. INTO BEER ROAD. SOUTH. INTO BEER ROAD. SOUTH. INTO BEER ROAD. LEFT INTO BEER ROAD. SOUTH. INTO BEER ROAD. LEFT INTO BEER ROAD. SOUTH. INTO BEER ROAD. LEFT INTO BEER ROAD. LEFT INTO UNBILD ROAD RIGHT. INTO WEST STREET OF INTO GALE. STREET INTO GETER ROAD. SOUTH. AND WEST STREET ROAD. INTO WEST STREET INTO ROAD RECED TO CANONAGE ROAD. LEFT INTO MORPICK AVENUE (ALONG WARWICK AVENUE (ALONG W		ROUTE 2			
<ul> <li>FROM RANK NO. 70 ON DURBAR ROAD, ALONG DUNBAR ROAD, RIGHT INTO WIGGINS ROAD, LEFT INTO BELLAIR ROAD, RIGHT INTO JAN SMUTH HIGHWAY. LEFT INTO BRICKFELD ROAD. LEFT INTO RANDLES ROAD, LEFT INTO BERLA ROAD. NOT HE WESTERN RREEWAY (NS). EASTBOUND, THE NS, LEFT INTO MOFF RAME T BERLA ROAD DUOTH, RIGHT INTO GOLEANS GOAD, LEFT INTO BERLA ROAD SOUTH, NITO DE ENA STREET OPPOSITE SOLDIERS WAY BUS RANK.</li> <li>ALTERNATIVE - ROUTE</li> <li>HINTO AND AND ROAD ALONG DUNBAR ROAD. LEFT INTO BOOTH ROAD INTO FRANCOIS ROAD, LEFT INTO UMBILO ROAD RIGH BEREA ROAD INTO WEST STREET OR INTO GALE STREET RIGHT INTO MOORE ROAD. LEFT INTO WARNICK AVENUE (ALONG WARNICK AVENUE (ALONG WARNICK AVENUE)</li> <li>HINTO QUEEN STREET, RIGHT INTO VICTORIA STREET TO THE END POINT ON VICTORIA STREET OPPOSITE SOLDIERS WAY BUS RANK.</li> <li>RESTRICTED FROM PICKING UP ALONG BEREA ROAD SUTH AND WEST STREET</li> <li>21004R21004R0047783 - DURBAR ROAD, ALONG DURBAR ROAD, RIGHT INTO WICTORIA STREET OPPOSITE SOLDIERS WAY BUS RANK.</li> <li>RESTRICTED FROM PICKING UP ALONG BEREA ROAD SUTH AND WEST STREET</li> <li>21004R21004R0047783 - DURBAR ROAD, ALONG DURBAN METRO</li> <li>INWARD JORNEY</li> <li>FROM RANK NO 70 ON DUNBAR ROAD, ALONG DURBAR ROAD, RIGHT INTO WICTORIA STREET TO THO BELLAIR ROAD, RIGHT INTO JAN SMUTH HIGHWAY. LEFT INTO AND STREKET, INTO CANONGATE ROAD, NICHT INTO WICGINS ROAD, LEFT INTO BALLAIR ROAD, RIGHT INTO JAN SMUTH HIGHWAY. LEFT INTO AND STREKET, RIGHT INTO COMBRA ROAD, RIGHT INTO JAN SMUTH HIGHWAY. LEFT INTO AND STREKET, RIGHT INTO DURBAN (CANONGATE SOUTH TAXI RANK)</li> <li>FROM RANK NO 70 ON DUNBAR ROAD, ALONG DURBAR ROAD, RIGHT INTO JAN SMUTH HIGHWAY. LEFT INTO BRICKFIELD ROAD, LEFT INTO AND STREET RITO DELLAIR ROAD, RIGHT INTO JANS SATE ROAD, RIGHT INTO JAN SMUTS HIGHWAY, LEFT INTO BRICKFIELD ROAD, LEFT INTO AND STREET ROAD. RIGHT INTO JANG RURA ROAD, RIGHT INTO JANS MUTS HIGHWAY. LEFT INTO BRICKFIEL ROAD, NOTH TAXI RANK.</li> <li>RETURN JOURNEY</li> <li>RETURN JOURNEY<th></th><th>INWARD JOURN</th><th>EY</th><th></th><th></th></li></ul>		INWARD JOURN	EY		
<ul> <li>HIGHWAY, LEFT INTO BRICKFIELD ROAD, LEFT INTO RANDLES ROAD, LEFT INTO AN ORRAMP TO THE WESTERN FREEWAY (N3), EASTBOUND, THE N3, LEFT INTO NO FFRAMP TO BEREA ROAD NORTH, RIGHT INTO BOTAN GARDENS ROAD, LEFT INTO ARAD SOUTH, INTO BEREA ROAD NORTH, RIGHT INTO WICTORIA STREET TO THE END OF POINT ON V STREET COPOSITE SOLDIERS WAY BUS RANK.</li> <li>ALTERNATIVE - ROUTE</li> <li>FROM RANK NO.70 ON DUNBAR ROAD ALONG DUNBAR ROAD, LEFT INTO BOOTH ROAD INTO FRANCOIS ROAD, LEFT INTO UMBILO ROAD (RIGHT ROAD WASNICK AVENUE (ALONG WASNICK) AVENUE (ALONG WASNICK)</li></ul>		FROM RANK NO	. 70 (DURBAR ROAD) CATO MANOR TO DURBAN (VICTO	ORIA STREET	TAXI STOP)
<ul> <li>FROM PANK NO.70 ON DUNBAR ROAD ALONG DUNBAR ROAD, LEFT INTO BOOTH ROAD INTO FRANCIDS ROAD, LEFT INTO UNBILO ROAD (RIG) BEREA ROAD INTO WEST STREET RIGHT INTO WORKST STREET ON THE CANONGATE SOUTH TAXI RANK/ OR (RIGHT) INTO WEST STREET]. LEFT INTO FIELD STREET INTO ENTERED TO THE ADD POINT ON VICTORIA STREET OPPOSITE SOLDIERS WAY BUS RANK.</li> <li>RESTRICTED FROM PICKING UP ALONG BEREA ROAD SOUTH AND WEST STREET</li> <li>21004R21004R20047783 - DURBAN METRO TO DURBAN METRO</li> <li>INWARD JOURNEY</li> <li>FROM RANK NO.70 (DUNBAR ROAD) CATO MANOR TO DURBAN METRO</li> <li>INWARD JOURNEY</li> <li>FROM RANK NO.70 (DUNBAR ROAD) CATO MANOR TO DURBAN (CANONGATE SOUTH TAXI RANK)</li> <li>FROM RANK NO.70 (DUNBAR ROAD) CATO MANOR TO DURBAN ROAD, CET INTO MONTAMINAN()</li> <li>FROM RANK NO.70 (DUNBAR ROAD) CATO MANOR TO DURBAN ROAD, CET INTO MONTAMINAN()</li> <li>FROM RANK NO.70 (DUNBAR ROAD, LONG DUNBAR ROAD, RIGHT INTO WIGGINS ROAD, LEFT INTO BELLAIR ROAD, RIGHT INTO JAN SMUTTHIG BRICKFIELD ROAD, LEFT INTO BRICKFIELD ROAD, LEFT INTO BRICKFIELD ROAD, LEFT INTO MORTH, ALONG BEREA ROAD NORTH, INTO OLD DUTCH ROAD, RIGHT INTO JAN SMUTTHIGO NO NARAWE TO THE WESTERT FREEMAY, (N3), EASTBOUND ALET INTO AN ONFRAM TO THE WESTERT FREEMAY, (N3), EASTBOUND ALET INTO AN ONFRAM TO CANONGATE SOUTH TAXI RANK.</li> <li>RETURN JOURNEY</li> <li>RETURN JOURNEY</li> <li>RETURN JOURNEY</li> <li>RETURN JOURNEY</li> <li>RETURN JOURNEY</li> <li>RETURN JOURNEY</li> <li>FROM VICTORIA STREET NEETERM FREEWAY (N3), WESTBOUND, LEFT INTO AN OFF-RAMP TO BRICKFIELD ROAD, LEFT INTO BRICKFIELD ROAD, LEFT INTO BRICKFIELD ROAD, LEFT INTO BRICKFIELD ROAD, ILEFT INTO STOP TO STARTING POINT: RANK NO:70 (DUNBAR ROAD), CATO MANOR.</li> <li>HITO CANONGATE ROAD, INTO THE WESTERM FREEWAY (N3), WESTBOUND, LEFT INTO AN OFF-RAMP TO BRICKFIELD ROAD, LEFT INTO B</li></ul>		HIGHWAY, LEFT THE N3, LEFT IN ROAD, INTO WE	INTO BRICKFIELD ROAD, LEFT INTO RANDLES ROAD, ITO AN OFF-RAMP T BEREA ROAD NORTH, RIGHT INTO ST STREET LEFT INTO FIELD STREET LEFT INTO QUEE	LEFT INTO AN BOTANIC GA	ONRAMP TO THE WESTERN FREEWAY (N3), EASTBOUND, ALONG RDENS ROAD, LEFT INTO BEREA ROAD SOUTH, INTO BEREA
<ul> <li>12.2 21004R21004R00047783 - DURBAN METRO TO DURBAN METRO</li> <li>INWARD JOURNEY</li> <li>FROM RANK NO.70 (DUNBAR ROAD) CATO MANOR TO DURBAN (CANONGATE SOUTH TAXI RANK)</li> <li>FROM RANK NO.70 (DUNBAR ROAD, LCOM DUNBAR ROAD, RIGHT INTO WIGGINS ROAD, LEFT INTO BELLAIR ROAD, RIGHT INTO JAN SMUTH HIGHWAY, LEFT INTO BRICKFIELD ROAD, LEFT INTO RANDLES ROAD, LEFT INTO AN ON-RAMP TO THE WESTERN FREEWAY (N3), EASTBOUND ALONG THE NS, LEFT INTO AN OFF-RAME TO BEREA ROAD NORTH, ALONG BEREA ROAD NORTH, INTO OLD DUTCH ROAD, RIGHT INTO MARKE ROAD, RIGHT INTO LEOPOLD STREET, INTO CANONGATE ROAD AND PROCEED TO THE END POINT AT CANONGATE SOUTH TAXI RANK.</li> <li>RETURN JOURNEY</li> <li>FROM CANONGATE ROAD SOUTH TAXI RANK (DURBAN) TO STARTING POINT: RANK NO.70 (DURBAR ROAD) CATO MANOR.</li> <li>INTO CANONGATE ROAD, INTO WESTERN FREEWAY (N3), WESTBOUND, LEFT INTO AN OFF-RAMP TO BRICKFIELD ROAD, LEFT INTO BELLAIR ROAD, RIGHT INTO WIGGINS ROAD, LEFT INTO DUNBAR ROAD, ALONG DUNBAR AND PROCEED TO RANK NO.70 ON DUNBAR ROAD.</li> <li>RETURN JOURNEY</li> <li>FROM VICTORIA STREET TAXI STOP TO STARTING POINT: RANK NO.70 (DUNBAR ROAD) CATO MANOR.</li> <li>RETURN JOURNEY</li> <li>FROM VICTORIA STREET TAXI STOP TO STARTING POINT: RANK NO.70 (DUNBAR ROAD) CATO MANOR.</li> <li>FROM PICK UP POINT ON VICTORIA STREET, RIGHT INTO QUEEN STREET, RIGHT INTO RUSSEL STREET, LEFT INTO LEOPOLD STREET, INTO CANONGATE ROAD, INTO THE WESTERN FREEWAY (N3) WESTBOUND, LEFT INTO RUSSEL STREET, LEFT INTO LEOPOLD STREET, INTO CANONGATE ROAD, INTO THE WESTERN FREEWAY (N3) WESTBOUND, LEFT INTO AN OFF-RAMP TO BRICKFIELD ROAD, LEFT INTO BRICKFIELD ROAD, ROAD ROAD, ROAD, DUNBAR ROAD, ROAD, ROAD STREET, RIGHT INTO NOR ROAD, LEFT INTO BUNBAR ROAD, PROCEED TO RANK NO.70 ON DUNBAR ROAD, CONS OVER BOOTH ROAD, LEFT INTO DUNBAR ROAD, LEFT INTO BRICKFIELD ROAD, AND PROCEED TAXI STOPE TO STARTING POINT: RANK NO:70 (DUNBAR ROAD, ROAD, LEFT INTO BRICKFIELD ROAD, AND PROCEED ALONG BELLAR ROAD, ALONG DUNBAR ROAD, CROSS OVE</li></ul>		FROM RANK NO BEREA ROAD IN LEFT INTO CANO	.70 ON DUNBAR ROAD ALONG DUNBAR ROAD, LEFT IN ITO WEST STREET OR INTO GALE STREET, RIGHT INTO DNGATE ROAD AND PROCEED TO CANONGATE SOUTH	D MOORE ROA H TAXI RANK}	AD, LEFT INTO WARWICK AVENUE {ALONG WARWICK AVENUE, OR {RIGHT INTO WEST STREET}] - LEFT INTO FIELD STREET, LEFT
<ul> <li>INWARD JOUREY FROM RANK NO.70 (DUNBAR ROAD) CATO MANOR TO DURBAN (CANONGATE SOUTH TAXI RANK)</li> <li>FROM RANK NO.70 (DUNBAR ROAD), ALONG DUNBAR ROAD, RIGHT INTO WIGGINS ROAD, LEFT INTO BELLAIR ROAD, RIGHT INTO JAN SMUT: HIGHWAY, LEFT INTO BRICKFIELD ROAD, LEFT INTO RANDLES ROAD, LEFT INTO AN ON-RAMP TO THE WESTERN FREEWAY, (N3), EASTBOUND ALONG THE N3, LEFT INTO AN OFF-RAMP TO BEREA ROAD NORTH, ALONG BEREA ROAD NORTH, INTO OLD DUTCH ROAD, RIGHT INTO MARKE ROAD, RIGHT INTO LEOPOLD STREET, INTO CANONGATE ROAD AND PROCEED TO THE END POINT AT CANONGATE SOUTH TAXI RANK.</li> <li>RETURN JOURNEY FROM CANONGATE ROAD SOUTH TAXI RANK (DURBAN) TO STARTING POINT: RANK NO.70 (DURBAR ROAD) CATO MANOR.</li> <li>INTO CANONGATE ROAD, INTO WESTERN FREEWAY (N3), WESTBOUND, LEFT INTO AN OFF-RAMP TO BRICKFIELD ROAD, ALONG DUNBAR ROAD, RIGHT INTO JAN SMUTS HIGHWAY, LEFT INTO BELLAIR ROAD, RIGHT INTO WIGGINS ROAD, LEFT INTO DUNBAR ROAD, ALONG DUNBAR ROAD, RIGHT INTO JAN SMUTS HIGHWAY, LEFT INTO BELLAIR ROAD, RIGHT INTO WIGGINS ROAD, LEFT INTO LEOPOLD STREET, INTO CANONGATE ROAD, INTO THE WESTERN FREEWAY (N3), WESTBOUND, LEFT INTO AN OFF-RAMP TO BRICKFIELD ROAD, LEFT INTO BUNDAR ROAD.</li> <li>RETURN JOURNEY FROM VICTORIA STREET TAXI STOP TO STARTING POINT: RANK NO.70 (DUNBAR ROAD) CATO MANOR.</li> <li>FROM PICK UP POINT ON VICTORIA STREET, RIGHT INTO QUEEN STREET, RIGHT INTO AN OFF-RAMP TO BRICKFIELD ROAD, LEFT INTO BRICKFIEL ROAD, INTO THE WESTERN FREEWAY (N3), WESTBOUND, LEFT INTO AN OFF-RAMP TO BICKKFIELD ROAD, LEFT INTO BRICKFIEL ROAD, NAUTS HIGHWAY, LEFT INTO BELLAIR ROAD, RIGHT INTO WIGGINS ROAD, LEFT INTO DUNBAR ROAD PROCEED TO RANK NO.70 ON DUNBAR ROAD, TO DURBAR ROAD, CONSOS OVER BOOTH ROAD, NICHT INTO DUNBAR ROAD, LEFT INTO BRICKFIEL ROAD, AND PROCEED TO ANONG RETURN ALONG DUNBAR ROAD, CONSOS OVER BOOTH ROAD, NICHT INTO BOOTH ROAD, LEFT INTO SUNDERLAND RO LEFT INTO DUNCARAN DRIVE, RETURN ALONG DUNBAR ROAD, CONSOS OVER BOOTH ROAD, RIGHT INTO BOOTH ROAD, LEFT INTO SUNDERLAND RO ALONG THE ROS</li></ul>		RESTRICTED FR	OM PICKING UP ALONG BEREA ROAD SOUTH AND WE	ST STREET	
<ul> <li>FROM RANK NO.70 (DUNBAR ROAD) CATO MANOR TO DURBAN (CANONGATE SOUTH TAXI RANK)</li> <li>FROM RANK NO.70 (DUNBAR ROAD, ALONG DUNBAR ROAD, RIGHT INTO MIGGINS ROAD, LEFT INTO BELLAIR ROAD, RIGHT INTO JAN SMUTH HIGHWAY, LEFT INTO SRICKFIELD ROAD, LEFT INTO RANDLES ROAD, LEFT INTO AN ON-RAMP TO THE WESTERN FREEWAY, (N3), EASTBOUND ALONG THE N3, LEFT INTO AN OFF-RAMP TO BEREA ROAD NORTH, ALONG BEREA ROAD NORTH, INTO OLD DUTCH ROAD, RIGHT INTO MARKE ROAD, RIGHT INTO LEOPOLD STREET, INTO CANONGATE ROAD AND PROCEED TO THE END POINT AT CANONGATE SOUTH TAXI RANK.</li> <li>RETURN JOURNEY</li> <li>FROM CANONGATE ROAD, INTO WESTERN FREEWAY (N3), WESTBOUND, LEFT INTO AN OFF-RAMP TO BRICKFIELD ROAD, LEFT INTO BRICKFIEL ROAD, RIGHT INTO JAN SMUTS HIGHWAY, LEFT INTO BELLAIR ROAD, RIGHT INTO WIGGINS ROAD, LEFT INTO DUNBAR ROAD, ALONG DUNBAR AND PROCEED TO RANK NO:70 ON DUNBAR ROAD.</li> <li>RETURN JOURNEY</li> <li>FROM PICK UP POINT ON VICTORIA STREET, RIGHT INTO BUEN STREET, RIGHT INTO RUSSEL STREET, LEFT INTO LEOPOLD STREET, INTO CANONGATE ROAD, JUTO THE WESTERN FREEWAY (N3) WESTBOUND, LEFT INTO AN OFF-RAMP TO BRICKFIELD ROAD, LEFT INTO BRICKFIELD ROAD, JUTO THO VICTORIA STREET, RIGHT INTO QUEEN STREET, RIGHT INTO NUGSEL STREET, LEFT INTO LEOPOLD STREET, INTO CANONGATE ROAD, JUTO THE WESTERN FREEWAY (N3) WESTBOUND, LEFT INTO AN OFF-RAMP TO BRICKFIELD ROAD, LEFT INTO SUNDERLAND PROCEED TO RANK NO:70 ON DUNBAR ROAD.</li> <li>21004R2100407085 - CATO MANOR (DUNBAR ROAD, RIGHT INTO WIGGINS ROAD, LEFT INTO DUNBAR ROAD, ALONG DUNBAR ROAD PROCEED TO RANK NO:70 ON DUNBAR ROAD.</li> <li>21004R210040047785 - CATO MANOR (DUNBAR ROAD, CROSS OVER BOOTH ROAD, LIGT INTO DUNBAR ROAD, LEFT INTO SUDLERLAN ROAD, CROSS OVER BOOTH ROAD, LIGT INTO DOAD, LEFT INTO SUDDERLAND RO LEFT INTO DUMKURA ROAD, ALONG DUNBAR ROAD, CROSS OVER BOOTH ROAD, LEFT INTO DUNBAR ROAD, LEFT INTO SUDDERLAND ROAD, LEFT INTO AND OFF-RAMP TO THE WESTERT FREEWAY (N3), EASTBOUND ALONG RAUK NO.70 DUNBAR ROAD, TO THE RANK ON SOLLAR ROAD, A</li></ul>	12.2	21004R21004R00	0047783 - DURBAN METRO TO DURBAN METRO		
FROM RANK NO.70 ON DUNBAR ROAD, ALONG DUNBAR ROAD, RIGHT INTO WIGGINS ROAD, LEFT INTO BELLAIR ROAD, RIGHT INTO JAN SMUT- HIGHWAY, LEFT INTO BRICKFIELD ROAD, LEFT INTO BADAD, CADAD NORTH, ALONG BEREA ROAD NORTH, INTO ULD DUTCH ROAD, RIGHT INTO MARKE ROAD, RIGHT INTO LEOPOLD STREET, INTO CANONGATE ROAD NORTH, ALONG BEREA ROAD NORTH, INTO OLD DUTCH ROAD, RIGHT INTO MARKE ROAD, RIGHT INTO LEOPOLD STREET, INTO CANONGATE ROAD AND PROCEED TO THE END POINT AT CANONGATE SOUTH TAXI RANK. RETURN JOURNEY FROM CANONGATE ROAD SOUTH TAXI RANK (DURBAN) TO STARTING POINT: RANK NO:70 (DURBAR ROAD) CATO MANOR. INTO CANONGATE ROAD SOUTH TAXI RANK (DURBAN) TO STARTING POINT: RANK NO:70 (DURBAR ROAD) CATO MANOR. INTO CANONGATE ROAD INTO WESTERN FREEWAY (N3), WESTBOUND, LEFT INTO AN OFF-RAMP TO BRICKFIELD ROAD, LEFT INTO BRICKFIEL ROAD, RIGHT INTO JAN SMUTS HIGHWAY, LEFT INTO BELLAIR ROAD, RIGHT INTO WIGGINS ROAD, LEFT INTO DUNBAR ROAD, ALONG DUNBAR AND PROCEED TO RANK NO:70 ON DUNBAR ROAD. RETURN JOURNEY FROM VICTORIA STREET TAXI STOP TO STARTING POINT: RANK NO:70 (DUNBAR ROAD) CATO MANOR. FROM VICTORIA STREET TAXI STOP TO STARTING POINT: RANK NO:70 (DUNBAR ROAD) CATO MANOR. FROM VICTORIA STREET TAXI STOP TO STARTING ROAD, LEFT INTO AN OFF-RAMP TO BRICKFIELD ROAD, LEFT INTO BRICKFIELD RIGHT INTO JAN SMUTS HIGHWAY. LEFT INTO BELLAIR ROAD, RIGHT INTO WIGGINS ROAD, LEFT INTO LEOPOLD STREET, INTO CANONGATE ROAD, JUNTO THE WESTERN FREEWAY (N3) WESTBOUND, LEFT INTO AN OFF-RAMP TO BRICKFIELD ROAD, LEFT INTO BRICKFIELD RIGHT INTO JAN SMUTS HIGHWAY. LEFT INTO BELLAIR ROAD, RIGHT INTO WIGGINS ROAD, LEFT INTO DUNBAR ROAD. PROCEED TO RANK NO:70 ON DUNBAR ROAD. COMORATE ROAD, UNDER ROAD, LEFT INTO BELLAR ROAD, ROAD NOTH INTO WIGGINS ROAD, LEFT INTO SUNDERLAND RO PROCEED TO RANK NO:70 DUNBAR ROAD. ALONG DUNBAR ROAD, LET INTO BANG ROAD, COSS OVER BOOTH ROAD, NIGHT INTO DADA, LEFT INTO SUNDERLAND RO LEFT INTO JUNKDAN ROAD, LEFT INTO BEREA ROAD NORTH INTO ON ON-RAMP TO RIGKFIELD ROAD, LEFT INTO SUNDERLAND RO STREET, INTO BOTANIC DANOR BELLAIR ROAD T					
<ul> <li>FROM CANONGATE ROAD SOUTH TAXI RANK (DURBAN) TO STARTING POINT: RANK NO:70 (DURBAR ROAD) CATO MANOR.</li> <li>INTO CANONGATE ROAD, INTO WESTERN FREEWAY (N3), WESTBOUND, LEFT INTO AN OFF-RAMP TO BRICKFIELD ROAD, LEFT INTO BRICKFIEL ROAD, RIGHT INTO JAN SMUTS HIGHWAY, LEFT INTO BELLAIR ROAD, RIGHT INTO WIGGINS ROAD, LEFT INTO DUNBAR ROAD, ALONG DUNBAR AND PROCEED TO RANK NO:70 ON DUNBAR ROAD.</li> <li>RETURN JOURNEY FROM VICTORIA STREET TAXI STOP TO STARTING POINT: RANK NO:70 (DUNBAR ROAD) CATO MANOR.</li> <li>FROM PICK UP POINT ON VICTORIA STREET, RIGHT INTO QUEEN STREET, RIGHT INTO RUSSEL STREET, LEFT INTO LEOPOLD STREET, INTO CANONGATE ROAD, INTO THE WESTERN FREEWAY (N3) WESTBOUND, LEFT INTO AN OFF-RAMP TO BRICKFIELD ROAD, LEFT INTO BRICKFIELD RIGHT INTO JAN SMUTS HIGHWAY, LEFT INTO BELLAIR ROAD, RIGHT INTO MUGGINS ROAD, LEFT INTO DUNBAR ROAD, ALONG DUNBAR ROAD PROCEED TO RANK NO:70 ON DUNBAR ROAD.</li> <li>12.3 21004R21004R7085 - CATO MANOR (DUNBAR ROAD) TO DURBAN (CANNON GATE SOUTH) FROM RANK NO:70 DUNBAR ROAD, ALONG DUNBAR ROAD, CROSS OVER BOOTH ROAD, INTO RIDGE VIEW ROAD, LEFT INTO SUNDERLAND RO LEFT INTO MKUBAAN DRIVE, RETURN ALONG UMKUBAAN DRIVE, RIGHT INTO RIDGE VIEW ROAD, RIGHT INTO SUNDERLAND RO LEFT INTO DANOS BELLAIR ROAD TO THE RANK ON BELLAIR ROAD, AND PROCEED ALONG BELLAR ROAD, SOLONG AND PROCEED ALONG BELLAR ROAD, SOLONG NDE ROAD, LEFT INTO BRICKFIELD ROAD, LEFT INTO BREA ROAD NORTH INTO OLD DUTCH ROAD, RIGHT INTO MARKET STREET, RIGHT INTO LEOPO STREET, INTO CANONGATE SOUTH TAXI RANK.</li> <li>ALTERNATIVE RIGHT INTO BOTANIC GARDENS ROAD, LEFT INTO BEREA ROAD SOUTH, INTO BEREA ROAD, INTO WEST STREET, LEFT INTO FIELD STREET, LI INTO QUEEN STREET, RIGHT INTO VICTORIA STREET TO THE END POINT ON VICTORIA STREET OPPOSITE SOLDIERS WAY BUS RANK AND RE AS PER 4.2 OR 4.4</li> <li>RETURN FROM VICTORIA STREET TA</li></ul>		FROM RANK NO HIGHWAY, LEFT ALONG THE N3,	70 ON DUNBAR ROAD, ALONG DUNBAR ROAD, RIGHT INTO BRICKFIELD ROAD, LEFT INTO RANDLES ROAD, LEFT INTO AN OFF-RAMP TO BEREA ROAD NORTH, AL	INTO WIGGIN LEFT INTO AN ONG BEREA I	S ROAD, LEFT INTO BELLAIR ROAD, RIGHT INTO JAN SMUTS I ON-RAMP TO THE WESTERN FREEWAY, (N3), EASTBOUND, (N3), ROAD NORTH, INTO OLD DUTCH ROAD, RIGHT INTO MARKET
<ul> <li>ROAD, RIGHT INTO JAN SMUTS HIGHWAY, LEFT INTO BELLAIR ROAD, RIGHT INTO WIGGINS ROAD, LEFT INTO DUNBAR ROAD, AND PROCEED TO RANK NO:70 ON DUNBAR ROAD.</li> <li>RETURN JOURNEY</li> <li>FROM VICTORIA STREET TAXI STOP TO STARTING POINT: RANK NO:70 (DUNBAR ROAD) CATO MANOR.</li> <li>FROM PICK UP POINT ON VICTORIA STREET, RIGHT INTO QUEEN STREET, RIGHT INTO RUSSEL STREET, LEFT INTO LEOPOLD STREET, INTO CANONGATE ROAD, INTO THE WESTERN FREEWAY (N3) WESTBOUND, LEFT INTO AN OFF-RAMP TO BRICKFIELD ROAD, LEFT INTO BRICKFIELD ROAD, LEFT INTO BRICKFIELD ROAD, LEFT INTO BRICKFIELD ROAD, LEFT INTO BELLAIR ROAD, RIGHT INTO WIGGINS ROAD, LEFT INTO DUNBAR ROAD, ALONG DUNBAR ROAD.</li> <li>21004R21004R00047785 - CATO MANOR (DUNBAR ROAD) TO DURBAN (CANNON GATE SOUTH)</li> <li>FROM RANK NO.70 DUNBAR ROAD, ALONG DUNBAR ROAD, CANNON GATE SOUTH)</li> <li>FROM RANK NO.70 DUNBAR ROAD, ALONG DUNBAR ROAD, CONSO SVER BOOTH ROAD, INTO RIDGE VIEW ROAD, LEFT INTO SUNDERLAND ROC LEFT INTO WIGUNS DAND, ROVE, RICHTI NITO RIDGE VIEW ROAD, RIGHT INTO SUNDERLAND ROC LEFT INTO BULK ROAD, AND PROCEED ALONG BELLAIR ROAD TO THE RANK ON BELLAIR ROAD, AND PROCEED ALONG BELLAIR ROAD TO THE RANK ON BELLAIR ROAD, AND PROCEED ALONG BELLAIR ROAD, LEFT INTO BANK MUTTH HIGHWAY, LEFT INTO BRICKFIELD ROAD, LEFT INTO BANDLES ROAD, LEFT INTO MARKET STREET, RIGHT INTO JAN SMUTTH HIGHWAY, LEFT INTO BRICKFIELD ROAD, LEFT INTO BAND ROAD, LEFT INTO AN ON-RAMP TO THE WESTERN FREEWAY (N3), EASTBOUND ALONG THE N3, LEFT INTO AN OFF-RAMP TO BEREA ROAD NORTH INTO IDD DUTCH ROAD, RIGHT INTO MARKET STREET, RIGHT INTO FIELD STREET, INTO VICTORIA STREET, NIGHT INTO VICTORIA STREET, RIGHT INTO VICTORIA STREET, RIGHT INTO VICTORIA STREET TO THE END POINT ON VICTORIA STREET, OPPOSITE SOLDIERS WAY BUS RANK AND RE AS PER 4.2 OR 4.4</li> <li>RETURN</li> <li>RETURN</li> <li>FROM VICTORIA STREET TAXI STOP TO STARTING POINT: RANK NO: 70 (DUNBAR ROAD) CATO MANORS.</li> <li>FROM PICK UP POINT ON VICTORIA STREET, RIGHT INTO QUEEN STREET, R</li></ul>				POINT: RANK	NO:70 (DURBAR ROAD) CATO MANOR.
<ul> <li>FROM VICTORIA STREET TAXI STOP TO STARTING POINT: RANK NO:70 (DUNBAR ROAD) CATO MANOR.</li> <li>FROM PICK UP POINT ON VICTORIA STREET, RIGHT INTO QUEEN STREET, RIGHT INTO RUSSEL STREET, LEFT INTO LEOPOLD STREET, INTO CANONGATE ROAD, INTO THE WESTERN FREEWAY (N3) WESTBOUND, LEFT INTO AN OFF-RAMP TO BRICKFIELD ROAD, LEFT INTO BRICKFIELD RIGHT INTO JAN SMUTS HIGHWAY, LEFT INTO BELLAIR ROAD, RIGHT INTO WIGGINS ROAD, LEFT INTO DUNBAR ROAD, ALONG DUNBAR ROAD, ROCEED TO RANK NO:70 ON DUNBAR ROAD.</li> <li>21004R21004R00047785 - CATO MANOR (DUNBAR ROAD) TO DURBAN (CANNON GATE SOUTH)</li> <li>FROM RANK NO:70 DUNBAR ROAD, ALONG DUNBAR ROAD) CROSS OVER BOOTH ROAD, INTO RIDGE VIEW ROAD, LEFT INTO SUNDERLAND RC LEFT INTO UMKUBAAN DRIVE, RETURN ALONG DUMBAR ROAD, DROCEED ALONG BELLAIR ROAD AD TO THE RANK ON BELLAIR ROAD, AND PROCEED ALONG BELLAIR ROAD, LEFT INTO SUNDERLAND RC LEFT INTO BRICKFIELD ROAD, LEFT INTO AN ON-RAMP TO THE WESTERN FREEWAY (N3), EASTBOUND ALONG THE N3, LEFT INTO AN OFF-RAMP TO BEREAR ROAD NORTH INTO OLD DUTCH ROAD, RIGHT INTO MARKET STREET, RIGHT INTO LEOPO STREET, INTO CANONGATE SOUTH TAXI RANK.</li> <li>ALTERNATIVE</li> <li>RIGHT INTO BOTANIC GARDENS ROAD, LEFT INTO BEREA ROAD SOUTH, INTO BEREA ROAD, INTO WEST STREET, LEFT INTO FIELD STREET, LITITO THE END POINT ON VICTORIA STREET OPOSITE SOLDIERS WAY BUS RANK AND RE AS PER 4.2 OR 4.4</li> <li>RETURN</li> <li>FROM VICTORIA STREET TAXI STOP TO STARTING POINT: RANK NO: 70 (DUNBAR ROAD) CATO MANORS.</li> <li>FROM VICTORIA STREET TAXI STOP TO STARTING POINT: RANK NO: 70 (DUNBAR ROAD) CATO MANORS.</li> <li>FROM VICTORIA STREET TAXI STOP TO STARTING POINT: RANK NO: 70 (DUNBAR ROAD) CATO MANORS.</li> <li>FROM VICTORIA STREET TAXI STOP TO STARTING POINT: RANK NO: 70 (DUNBAR ROAD) CATO MANORS.</li> <li>FROM VICTORIA S</li></ul>		ROAD, RIGHT IN	ITO JAN SMUTS HIGHWAY, LEFT INTO BELLAIR ROAD, I		
<ul> <li>CANONGATE ROAD, INTO THE WESTERN FREEWAY (N3) WESTBOUND, LEFT INTO AN OFF-RAMP TO BRICKFIELD ROAD, LEFT INTO BRICKFIELD RIGHT INTO JAN SMUTS HIGHWAY, LEFT INTO BELLAIR ROAD, RIGHT INTO WIGGINS ROAD, LEFT INTO DUNBAR ROAD, ALONG DUNBAR ROAD</li> <li>21004R21004R00047785 - CATO MANOR (DUNBAR ROAD) TO DURBAN (CANNON GATE SOUTH) FROM RANK NO.70 DUNBAR ROAD, ALONG DUNBAR ROAD, CROSS OVER BOOTH ROAD, INTO RIDGE VIEW ROAD, LEFT INTO SUNDERLAND RO LEFT INTO UMKUBAAN DRIVE, RETURN ALONG UMUBAA NDRIVE, RIGHT INTO RIDGE VIEW ROAD, RIGHT INTO SUNDERLAND RO LEFT INTO UMKUBAAN DRIVE, RETURN ALONG UMKUBAAN DRIVE, RIGHT INTO RIDGE VIEW ROAD, RIGHT INTO SUNDERLAND RO LEFT INTO UMKUBAAN DRIVE, RETURN ALONG UMKUBAAN DRIVE, RIGHT INTO RIDGE VIEW ROAD, RIGHT INTO BOOTH ROAD, LEFT INTO BELLAIR ROAD TO THE RANK ON BELLAIR ROAD, AND PROCEED ALONG BELLAIR ROAD, ALONG DTHE RANK NO BELLAIR ROAD, AND PROCEED ALONG BELLAIR ROAD, LEFT INTO ANNON-RAMP TO THE WESTERN FREEWAY (N3), EASTBOUND ALONG THE N3, LEFT INTO DAICKFIELD ROAD, LEFT INTO RANDLES ROAD, LEFT INTO AN ON-RAMP TO THE WESTERN FREEWAY (N3), EASTBOUND ALONG THE N3, LEFT INTO AN OFF-RAMP TO BEREA ROAD NORTH INTO OLD DUTCH ROAD, RIGHT INTO MARKET STREET, RIGHT INTO LEOPO STREET, INTO CANONGATE SOUTH TAXI RANK.</li> <li>ALTERNATIVE RIGHT INTO BOTANIC GARDENS ROAD, LEFT INTO BEREA ROAD SOUTH, INTO BEREA ROAD, INTO WEST STREET, LEFT INTO FIELD STREET, LI INTO QUEEN STREET, RIGHT INTO VICTORIA STREET TO THE END POINT ON VICTORIA STREET OPPOSITE SOLDIERS WAY BUS RANK AND RE AS PER 4.2 OR 4.4</li> <li>RETURN FROM VICTORIA STREET TAXI STOP TO STARTING POINT: RANK NO: 70 (DUNBAR ROAD) CATO MANORS. FROM PICK UP POINT ON VICTORIA STREET, RIGHT INTO QUEEN STREET, RIGHT INTO LEOPOLD STREET, INTO CANONGATE ROAD INTO THE WESTERN FREEWAY (N3), WESTBOUND, LEFT INTO AN OFF-RAMP TO BRICKFIELD ROAD, ALONG DUNBAR ROAD</li> <li>RIGHT INTO JAN SMUTS HIGHWAY, LEFT INTO BELLAIR ROAD, RIGHT INTO WIGGINS ROAD, LEFT INTO DUNBAR ROAD, ALONG DUNBAR ROAD</li> </ul>		RETURN JOURN FROM VICTORIA	EY STREET TAXI STOP TO STARTING POINT: RANK NO:70	0 (DUNBAR RO	DAD) CATO MANOR.
FROM RANK NO.70 DUNBAR ROAD, ALONG DUNBAR ROAD, CROSS OVER BOOTH ROAD, INTO RIDGE VIEW ROAD, LEFT INTO SUNDERLAND RO LEFT INTO UMKUBAAN DRIVE, RETURN ALONG UMKUBAAN DRIVE, RIGHT INTO RIDGE VIEW ROAD, RIGHT INTO BOOTH ROAD, LEFT INTO BELLAIR ROAD, AND PROCEED ALONG BELLAIR ROAD, TO THE RANK ON BELLAIR ROAD, AND PROCEED ALONG BELLAIR ROAD, LEFT INTO SANDT HIGHWAY, LEFT INTO BRICKFIELD ROAD, LEFT INTO RANDLES ROAD, LEFT INTO AN ON-RAMP TO THE WESTERN FREEWAY (N3), EASTBOUND ALONG THE N3, LEFT INTO AN OFF-RAMP TO BEREA ROAD NORTH INTO OLD DUTCH ROAD, RIGHT INTO MARKET STREET, RIGHT INTO LEOPO STREET, INTO CANONGATE SOUTH TAXI RANK. ALTERNATIVE RIGHT INTO BOTANIC GARDENS ROAD, LEFT INTO BEREA ROAD SOUTH, INTO BEREA ROAD, INTO WEST STREET, LEFT INTO FIELD STREET, LI INTO QUEEN STREET, RIGHT INTO VICTORIA STREET TO THE END POINT ON VICTORIA STREET OPPOSITE SOLDIERS WAY BUS RANK AND RE AS PER 4.2 OR 4.4 RETURN FROM VICTORIA STREET TAXI STOP TO STARTING POINT: RANK NO: 70 (DUNBAR ROAD) CATO MANORS. FROM PICK UP POINT ON VICTORIA STREET, RIGHT INTO QUEEN STREET, RIGHT INTO LEOPOLD STREET, INTO CANONGATE ROAD INTO THE WESTERN FREEWAY (N3), WESTBOUND, LEFT INTO RUSSEL STREET, LEFT INTO LEOPOLD STREET, INTO CANONGATE ROAD INTO THE WESTERN FREEWAY (N3), WESTBOUND, LEFT INTO AN OFF-RAMP TO BRICKFIELD ROAD, ALONG DUNBAR ROAD RIGHT INTO JAN SMUTS HIGHWAY, LEFT INTO BEREAR ROAD, RIGHT INTO WIGGINS ROAD, LEFT INTO LEOPOLD STREET, INTO CANONGATE ROAD INTO THE WESTERN FREEWAY (N3), WESTBOUND, LEFT INTO AN OFF-RAMP TO BRICKFIELD ROAD, ALONG DUNBAR ROAD		CANONGATE RO RIGHT INTO JAN	OAD, INTO THE WESTERN FREEWAY (N3) WESTBOUND I SMUTS HIGHWAY, LEFT INTO BELLAIR ROAD, RIGHT I	, LEFT INTO A	N OFF-RAMP TO BRICKFIELD ROAD, LEFT INTO BRICKFIELD ROAD,
RIGHT INTO BOTANIC GARDENS ROAD, LEFT INTO BEREA ROAD SOUTH, INTO BEREA ROAD, INTO WEST STREET, LEFT INTO FIELD STREET, LI INTO QUEEN STREET, RIGHT INTO VICTORIA STREET TO THE END POINT ON VICTORIA STREET OPPOSITE SOLDIERS WAY BUS RANK AND RE AS PER 4.2 OR 4.4 RETURN FROM VICTORIA STREET TAXI STOP TO STARTING POINT: RANK NO: 70 (DUNBAR ROAD) CATO MANORS. FROM PICK UP POINT ON VICTORIA STREET, RIGHT INTO QUEEN STREET, RIGHT INTO RUSSEL STREET, LEFT INTO LEOPOLD STREET, INTO CANONGATE ROAD INTO THE WESTERN FREEWAY (N3), WESTBOUND, LEFT INTO AN OFF-RAMP TO BRICKFIELD ROAD, LEFT INTO BUCKFIELD RIGHT INTO JAN SMUTS HIGHWAY, LEFT INTO BELLAIR ROAD, RIGHT INTO WIGGINS ROAD, LEFT INTO DUNBAR ROAD, ALONG DUNBAR ROAD	12.3	FROM RANK NO LEFT INTO UMKI ROAD, AND PRC HIGHWAY, LEFT ALONG THE N3,	.70 DUNBAR ROAD, ALONG DUNBAR ROÁD, CROSS OÙ UBAAN DRIVE, RETURN ALONG UMKUBAAN DRIVE, RIG DCEED ALONG BELLAIR ROAD TO THE RANK ON BELLA INTO BRICKFIELD ROAD, LEFT INTO RANDLES ROAD, LEFT INTO AN OFF-RAMP TO BEREA ROAD NORTH INT	VER BOOTH R GHT INTO RIDO NR ROAD, ANI LEFT INTO AN	OAD, INTÓ RIDGE VIEW ROAD, LEFT INTO SUNDERLAND ROAD, GE VIEW ROAD, RIGHT INTO BOOTH ROAD, LEFT INTO BELLAIR D PROCEED ALONG BELLAIR ROAD, RIGHT INTO JAN SMUTS I ON-RAMP TO THE WESTERN FREEWAY (N3), EASTBOUND,
FROM VICTORIA STREET TAXI STOP TO STARTING POINT: RANK NO: 70 (DUNBAR ROAD) CATO MANORS. FROM PICK UP POINT ON VICTORIA STREET, RIGHT INTO QUEEN STREET, RIGHT INTO RUSSEL STREET, LEFT INTO LEOPOLD STREET, INTO CANONGATE ROAD INTO THE WESTERN FREEWAY (N3), WESTBOUND, LEFT INTO AN OFF-RAMP TO BRICKFIELD ROAD, LEFT INTO BRICKFIELD RIGHT INTO JAN SMUTS HIGHWAY, LEFT INTO BELLAIR ROAD, RIGHT INTO WIGGINS ROAD, LEFT INTO DUNBAR ROAD, ALONG DUNBAR ROAD		RIGHT INTO BOT	REET, RIGHT INTO VICTORIA STREET TO THE END POI		
		FROM VICTORIA FROM PICK UP F CANONGATE RC RIGHT INTO JAN	POINT ON VICTORIA STREET, RIGHT INTO QUEEN STRI DAD INTO THE WESTERN FREEWAY (N3), WESTBOUND I SMUTS HIGHWAY, LEFT INTO BELLAIR ROAD, RIGHT I	EÈT, RIGHT IN ), LEFT INTO A	ITO ŔUSSEL STREET, LEFT INTO LEOPOLD STREET, INTO IN OFF-RAMP TO BRICKFIELD ROAD, LEFT INTO BRICKFIELD,
INTO GALE STREET, RIGHT INTO MOORE ROAD, LEFT INTO WARWICK AVENUE, [ALONG WARWICK AVENUE, LEFT INTO CANONGATE ROAD AN PROCEED TO CANONGATE SOUTH TAXI RANK] AND RETURN AS PER 4.2					ONG WARWICK AVENUE, LEFT INTO CANONGATE ROAD AND
FROM CANONGATE SOUTH TAXI RANK, INTO CANONGATE ROAD, INTO WESTERN FREEWAY N3, WESTBOUND, LEFT INTO CANONGATE ROAD, AN OFF-RAMP TO BRICKFIELD ROAD, RIGHT INTO JAN SMUTS HIGHWAY, LEFT INTO BELLAIR ROAD PROCEED LEFT INTO BOOTH ROAD, LEFT RIDGE VIEW ROAD, LEFT INTO SUNDERLAND ROAD, LEFT INTO UMKUBAAN DRIVE, RETURN ALONG UMKUBAAN DRIVE, RIGHT INTO RIDGE VIE ROAD, ACROSS BOOTH ROAD INTO DUNBAR ROAD AND PROCEED TO RANK NO: 70 ON DUNBAR ROAD.		AN OFF-RAMP T RIDGE VIEW RO	O BRICKFIELD ROAD, RIGHT INTO JAN SMUTS HIGHWA AD, LEFT INTO SUNDERLAND ROAD, LEFT INTO UMKUI	AY, LEFT INTC BAAN DRIVE,	) BELLAIR ROAD PROCEED LEFT INTO BOOTH ROAD, LEFT INTO RETURN ALONG UMKUBAAN DRIVE, RIGHT INTO RIDGE VIEW

*	1000		
		transport	GAZETTE
Q		Department:	LGKZNG39-2020-JAN
		Transport	REGION: ALL
	ASSELICANCE	Province of KwaZulu-Natal	REGION: ALL
12.4	21004R21004R0	0049190 - DURBAN METRO TO DURBAN ME	TRO
	INTO THE N3, W	S WAY TAXI RANK, RIGHT INTO FIELD STRI	EET, LEFT INTO LEOPOLD STREET, ALONG LEOPOLD STREET, INTO CANNONGATE ROAD, RAMP TO THE N2, ALONG THE N2, LEFT INTO INANDA ROAD OFF RAMP, LEFT INTO INANDA ER ANY OF THE ABOVE ROUTES.
12.5	239GUT2001840	0047779 - PUTNEY PLACE (ENSIMBINI) TO I	DURBAN TAXI RANK
	ENSIMBINI (PUT	NEY PLACE) TO DURBAN (VICTORIA STREE	ET TAXI STOP).
	INTO BOROUGH INTO BRICKFIEL INTO AN OFF-RA	I ROAD, LEFT INTO DUNBAR ROAD, RIGHT D ROAD, LEFT INTO RANDLES ROAD, LEFT AMP TO BEREA ROAD NORTH, RIGHT INTO NTO FIELD STREET, LEFT INTO QUEENS S	JBIAN AVENUE AND PUTNEY PLACE/STAFFORD CRESCENT, ALONG NUBIAN AVENUE, LEFT INTO WIGGINS ROAD, LEFT INTO BELLAIR ROAD, RIGHT INTO JAN SMUTS HIGHWAY LEFT 'INTO AN ON-RAMP TO THE WESTERN FREEWAY (N3)EASTBOUND, ALONG THE N3, LEFT BOTANIC GARDENS ROAD, LEFT INTO BEREA ROAD SOUTH, INTO BEREA ROAD INTO WEST IREET, RIGHT INTO VICTORIA STREET TO THE END POINT OF VICTORIA STREET OPPOSITE
	ALTERNATIVE		
	RIGHT INTO BO BEREA ROAD IN LEFT INTO CAN INTO QUEEN ST JOURNEY - FRC NUBIAN AVENU RIGHT INTO WIG BEREA ROAD N	ROUGH ROAD, RIGHT INTO DUNBAR ROAD ITO WEST STREET OR INTO GALE STREET ONGATE ROAD AND PROCEED TO CANONG REET, RIGHT INTO VICTORIA STREET TO 1 MM ENSIMBINI (PUTNEY PLACE) TO DURBAH E AND PUTNEY PLACE/STAFFORD CRESCE GGINS ROAD, LEFT INTO AN ON-RAMP TO 1	UBIAN AVENUE AND PUTNEY PLACE/STAFFORD CRESCENT, ALONG NUBIAN AVENUE, , LEFT INTO BOOTH ROAD, INTO FRANCOIS ROAD, LEFT INTO UMBILO ROAD (RIGHT INTO , RIGHT INTO MOORE ROAD, LEFT INTO WARWICK AVENUE (ALONG WARWICK AVENUE, GATE SOUTH TAXI RANK) OR RIGHT INTO WEST STREET) LEFT INTO FIELD STREET, LEFT THE END POINT ON VICTORIA STREET OPPOSITE SOLDIER'S WAY BUS RANK. INWARD I (CANONGATE SOUTH TAXI RANK)FROM THE STARTING POINT AT THE INTERSECTION OF SINT, ALONG NUBIAN AVENUE, LEFT INTO BOROUGH ROAD, LEFT INTO DUNBAR ROAD, THE WESTERN FREEWAY(N3), EASTBOUND, ALONG THE N3, LEFT INTO AN OFF-RAMP TO O MARKET ROAD, RIGHT INTO LEOPOLD STREET, INTO CANONGATE ROAD AND PROCEED INK.
	RESTRICTED FR	ROM PICKING UP ALONG BEREA ROAD SOU	JTH AND WEST STREET.
	RETURN		
	WESTBOUND LE ROAD, RIGHT IN END POINT AT T	EFT INTO AN OFF-RAMP TO BRICKFIELD RO	IMBINI (PUTNEY PL.) INTO CANONGATE ROAD, INTO THE WESTERN FREEWAY, (N3), DAD, LEFT INTO BRICKFIELD ROAD, RIGHT INTO JAN SMUTS HIGHWAY, LEFT INTO BELLAIR OAD, RIGHT INTO BOROUGH ROAD, RIGHT INTO NUBIAN AVENUE AND PROCEED TO THE ND PUTNEY PLACE AND STAFFORD CRESCENT. TO STARTING POINT: ENSIMB.
12.6	KZPRERC27162	78 - CATO MANOR TO ALBERT LUTHULI HO	SPITAL
	CRESCENT, LEF ZWELABASHA F UMKHUMBANE MNGOMEZULU, ROAD, RIGHT T CRESCENT, RIG SUNDERLAND, I SAME ROUTE.	T TO REDMOR ROAD, RIGHT TO BOWOOD ROAD AND RETURN ON ZWELABASHA ROAD DRIVE AND RETURN ON UMKHUBANE DRIV LEFT TO RIDGEVIEW ROAD, LEFT TO BOTI O SUNDERLAND ROAD, RIGHT TO BRAMCC SHT TO GRANBY PLACE, RETURN ON THE C RIGHT TO BOOTH ROAD, RIGHT TO BELLAI	UNDERLAND ROAD, RIGHT TO HOPEWELL ROAD, RIGHT TO LEY ROAD, LEFT TO BOWOOD CRESCENT, LEFT TO UPHILL ROAD, LEFT TO UMKHUMBANE DRIVE, RIGHT TO D, RIGHT TO UMKHUMBANE DRIVE, RIGHT TO TUTU MNGADI CIRCLE, RIGHT TO TO RIDGEVIEW ROAD, RIGHT TO RUSSEL MNGOMEZULU AND RETURN ON RUSSEL HI DLADLA ROAD, RETURN ON THE CIRCLE OF BOTHI DLADLA ROAD, LEFT TO RIDGEVIEW TE ROAD, RIGHT TO SUNDERLAND ROAD, LEFT TO AUM ROAD, RIGHT TO BOWOOD CIRCLE OF GRANBY CRESCENT, LEFT TO BOWOOD ROAD, LEFT TO AUM ROAD, LEFT TO R ROAD, LEFT TO NIGELA ROAD TO ALBERT LUTHULI TAXI RANK AND RETURN ON THE
12.7	KZPRERC27163	27 - CATO MANOR TO PINETOWN	
			TO WIGGENS ROAD, LEFT TO BELLAIR ROAD, LEFT TO JAN SMUTHS AVENUE, LEFT TO ST SSENGERS, LEFT TO MOODIE STREET, RIGHT TO HILL STREET TAXI RANK.
	RETURN ROUTE	E	
			T, LEFT TO CHAPEL STREET, RIGHT TO CROMPTON ROAD INTO M13, OFF-RAMP TO M13, LEFT TO DUNBAR ROAD AND PROCEED TO RANK NO. 70 IN CATO MANOR.

No. 2163 161

1				• • <b></b> -	
		transport		GAZETTE	
Sh		Department: Transport		LGKZNG39-2020-JAN	
~	STATE STATE	Province of KwaZulu-Natal		REGION: ALL	
1)	Application Nun	nber: APP0120641	2)	Gazette Number: LGKZNG39-2020-JAN	
	Applicant: EM K ID NO. 63082756		4)	Applicant Address: P O BOX 1851	
		ONGOMA TAXI ASSOCIATION		NONGOMA	
	Existing Licence ID NO. NOT APF	e Holder: NOT APPLICABLE PLICABLE	6)	3950 Existing Licence Holder Address: NOT APPLICABLE	
7)	Type of applicat	ion: NEW OPERATING LICENCE	8)	Operating Licence Number: NOTAVAILABLE	
	Vehicle Type: M		10)	1 X 15 (SEATED) + 0 (STANDING)	
11) 12.1	Region: ZULULA	ND D50364 - NONGOMA TO JOHANNESBURG			
12.1				TO R618, PROCEED ALONG R618 INTO R69, PROCEED ALONG R69	
	AND PASS VRYH PICK UP OR DRO PICK), TURN LEF INTO N3 SUBWA AND TURN LEFT	IEID AND CROSS OVER INTO R33; AT BLOOD RIVIER T J DP WILL BE MADE). AT NEWCASTLE TURN RIGHT INTO H T INTO R23 AND PROCEED TO STANDERTON, HEIDELB Y AND TURN RIGHT INTO N3. PROCEED ALONG N3 TO J	UNCTION TU N11. PROCEE ERG AND BA JOHANNESBU RISSIK STREE	IRN RIGHT INTO R34, AND PASS UTRECHT AND NEWCASTLE (NO ED ALONG N11 TO VOLKRUST (REFRESHMENT POINT) (NO PICK UP LFOUR (DROP CAN BE MADE, NO PICKS UPS), AND PROCEED JRG, AND PASS BOKSBURG, VOSLOORUS (NO PICK OR DROP) ET, INTO WOLMARANS STREET, TURN RIGHT INTO WANDERERS	
12.2	22076I1205CN10	151387 - NONGOMA TO VOSLOORUS.			
	VRYHEID TURN TURN RIGHT INT JUNCTION TURN PROCEED TO R PICK UPS) ON P BE DROPPED O	LEFT INTO ROAD R69 AND CROSS OVER R34 REACHING TO ROAD R34 PROCEED STRAIGHT ALONG THE MAIN R I RIGHT ALONG N11 PROCEED STRAIGHT TO VOLKRUS OBOTS TURN LEFT ALONG ROAD R23 TO HEIDELBURG ROCEEDING JUST BEFORE HEIDELBURG CROSS OVER FF, TURN RIGHT AND ENTER N3 HIGHWAY TO JOHANNE YOSS OVER TO ROBOTS TO THE APPROVED TAXI RANK	G T JUNCTIO OAD PASS U T AS OUR RE PROCEED S N3 SUBWAY SBURG AT I	D STRAIGHT ALONG THE MAIN ROAD PASS NGOME BEFORE N TAKE LEFT ALONG ROAD R33 TO DUNDEE AT BLOOD RIVER TRECHT (NO PICK UP OR DROP) AND PROCEED TO NEWCASTLE T FREHMENT POINT (NO PASSENGERS WILL BE PICKED UP) AND TRAIGHT TO BELFOUR (DROP CAN BE MADE AT BELFOUR, NO , DROP CAN BE MADE AT HELDELBURG IF NO PASSENGERS TO BOKSBURG VOLKRUST TURN LEFT ALONG BARRY MARIAN IN WITH A LOAD ALONG THE SAME ROUTE (NO PICK UPS TO BE	
12.3	22076I1205GJ10	151381 - NONGOMA TO JOHANNESBURG			
	FROM NONGOMA TAXI RANK TURN LEFT AT JUNCTION ALONG ROAD R618 PROCEED STRAIGHT ALONG THE MAIN ROAD PASS NGOME BEFORE VRYHIED TURN LEFT INTO ROAD R69 AND CROSS OVER R34 AND REACH T JUNCTION TAK LEFT ON ROAD R33 TO DUNDEE. AT BLOOD RIVER TURN RIGHT TO ROAD R34 PROCEED STRAIGHT ALONG THE MAIN ROAD PASS UTRECHT (NO PICK OR DROP) AND PROCEED TO NEWCASTLE T JUNCTION TURN RIGHT ALONG N11 PROCEED STRAIGHT TO VOLKRUST AS OUR REFRESTMENT POINT (NO PASSENGERS TO BE PICKED UP) AND PROCEED TO THE ROBOTS TURN LEFT ALONG ROAD R23 TO HEILDELBERG PROCEED STRAIGHT ALONG THE MAIN ROAD PAST BELFOUR (DROP CAN BE MADE AT BELFOUR NO PICK UPS) AND PROCEED BEFORE REACHING HEILDELBERG CROSS OVER N3 SUBWAY AND TURN RIGHT ENTERING N3 HIGHWAY TO JOHANNESBURG PROCEED STRAIGHT ALONG THE MAIN ROAD PASS BOKSBURG REACHING VOSLOORUS (NO PICK OR DROP IS MADE) AND EXIT LEFT ROAD M2 TO THE CITY, WHEN IN TOWN LEFT FROM M2 AND TAKE RISSIK STREET AND TURN RIGHT AT THE ROBOTS TURN RIGHT ALONG WANDERERS STREET AND TURN LEFT TURN LEFT TO THE TAXI CITY AS OUR DESTINATION, LOAD WILL BE TAKEN AND RETURN ALONG THE SAME ROUTE, NO DROP WILL BE MADE UNTIL REACHING NONGOMA MAGISTERIAL DISTRICT.				
12.4	22076I21004R10	050355 - NONGOMA TO DURBAN			
	FROM AN APPROVED NONGOMA TAXI RANK, TURN RIGHT TO NONGOMA MAIN ROAD INTO R66, PROCEED ALONG R66 AND PASS ULUNDI AND MELMOTH (NO DROP OR PICK UP WILL BE MADE). PROCEED INTO R34 AND PASS NDUNDULU AND TURN RIGHT INTO R66 AND PASS ESHOWE. FROM ESHOWE TOWN TURN LEFT TO TOTAL GARAGE (WHICH IS REFRESHMENT AREA. NO DROP OR PICK UP WILL BE MADE). PROCEED ALONG R66 AND PASS GINGINDLOVU (NO DROP OR PICK UP WILL BE MADE), AND PROCEED TO DOKODWENI N2 ON-RAMP TURN RIGHT AND JOIN N2 TOLL ROAD, PASS THROUGH UMVOTI PLAZA AND PASS BALLITO AND TURN INTO RIGHT INTO M4 (DROP MAY BE MADE, NO PICKUPS), AND PROCEED ALONG M4 TO DURBAN INTO ORDINANCE ROAD, TURN LEFT INTO SOLDIERS WAY (DROP OFF AT THE KINGS GATE), TURN RIGHT INTO LEOPOLD ROAD REACHING WARWICK AVENUE, TURN RIGHT AND (DROP CAN BE MADE AT MARKET, NO PICK-UPS. PROCEED TO ALBERT ROAD AND TURN RIGHT TO UMNGENI ROAD, AND EXIT LEFT TO OSBORNE STREET AT THE APPROVED TAXI RANK. OFF LOAD, LOAD AND RETURN ALONG THE FORWARD ROUTE IN REVERSE.				
	UMVOTI PLAZA	ED TAXI RANK IN NONGOMA FOLLOW ROUTE AS PER NO	II ROAD, TUF	P TO BALLITO, PROCEED ALONG N2 TOLL ROAD THROUGH IN LEFT AND DROP OFF AT THE DURBAN STATION, PROCEED TO ED ABOVE.	
	ALTERNATIVE ROUTE FROM APPROVED TAXI RANK IN NONGOMA, PROCEED TO N2 TOLL ROAD, EXITING LEFT INTO N3. PROCEED ALONG N3, EXIT TO M13. DROP-OFF AT ENGEN GARAGE, CROSS OVER TO WARWICK AVENUE, INTO ALICE ROAD (DROP WILL BE MADE AT GREY STREET), PROCEED TO AN APPROVED RANK AT OSBORNE STREET AND RETURN ALONG ROUTE NUMBER 1 ABOVE.				
12.5	22076I21007X10	151382 - NONGOMA TO HLABISA			
	FROM NONGOMA TAXI RANK TURN (L) TO MAIN ROAD AND TURN (R) ALONG (R618) VIA BUXEDEN TO APPROVED TAXI RANK IN HLABISA (NO PICK OR DROPS SHOULD BE MANDE ALONG THIS ROUTE).				
12.6	22076I2202BQ10	050359 - NONGOMA TO NEWCASTLE			
	TO R33 ALONG CAN BE MADE C		JUNCTION TI MADADENI (		
12.7	2207612206WA10	0050370 - FROM NONGOMA TO MANDINI AND RETURN			
12.8	22076I2206YH10050369 - FROM NONGOMA TO ULUNDI AND RETURN				

		transport Department: Transport Province of KwaZulu-Nat	al	GAZETTE LGKZNG39-2020-JAN REGION: ALL
12.9	FROM THE TAXI APPROVED TAX	I RANK IN ULUNDI WHERE LOAD OFI	OAD AND JOIN R66 AND PROCEED TO ULUNDI, F PASSENGERS WILL BE PICKED UP AT THE RAI	AT THE SECOND ROBOT, TURN LEFT INTO NK IN RETURN (DROP AND PICK UP WILL BE MADE
12.10	ALONG THE ROU 22076/220744100	JTE). 050371 - FROM NONGOMA TO MTUB/		
12.11		51388 - NONGOMA TO MTUBATUBA		
		618, CROSS OVER N2 TO MTUBATUE		SA, DROP IS MADE (NO PICK-UPS) AND PROCEED ING IS DONE ON RETURN. (NO PICK-UPS SHALL BE
12.12	220761220761000	50361 - NONGOMA TO PONGOLA		
	MAGUDU ALONO		5, PROCEED ALONG R66 AND PASS MAHLANGA: FT ALONG N2 ROAD, ENTERING TOWN, AND TU ORWARD ROUTE IN REVERSE.	
12.13	220761220761000	50365 - NONGOMA TO UMFOLOZI		
	L428 TO EZIMPIS D1819 TO KWA-M D1818 AND PRO PHANGODE AND	SINI AREA (DROPPING ONLY) AND RI MINYA AREA, INTO R618, TURN RIGH CEED TO KWAMPUNZA AREA AND R D RETURN TO R66. PROCEED ALONC	ETURN TO R66, PROCEEDING ALONG R66 TO D IT TO NONGOMA TOWN 2 INTO R66 AND PROCE ETURN TO R66. PROCEED ALONG R66 TO ESIG.	ED TO KWA-GOMONDO AREA, TURN LEFT ALONG ANGENI AREA AND TURN RIGHT INTO D1821 TO 03 TO MATHENI AREA AND UKHUKHO AND RETURN
12.14	220761220761000	50366 - NONGOMA TO MAPHOPHOM	A	
	LEFT INTO D185 PASS MPUMALA BACK INTO D181	5 TO EKUVUKENI AREA AND RETUR NGA AREA AND RETURN BACK INTO 10. PROCEED ALONG D1810 AND PA	N BACK INTO D1810. PROCEED ALONG D1810 AI	FT INTO D1903 TO DABHAZI AREA AND RETURN S HLABISA AND PROCEED TO MAPHOPHOMA
12.15	220761220761000	50367 - NONGOMA TO BUXEDEN		
			618, AT ESIPHAMBANWENI TURN RIGHT INTO D 6 TO ESIDINSINI AND PASS NJAMPELA AREA INT	1801 TO ESIKHOKHWANENI, TURN RIGHT INTO TO D1810, TURN RIGHT INTO R66 INTO NONGOMA
	TO R618 AND PF	D TAXI RANK IN NONGOMA UP TO F	TURN LEFT INTO D2032 TO MTHWADLANA AREA	D1857 TO DONGOTHULI AREA, AND RETURN BACK A AND RETURN BACK INTO R618 TO BUXEDEN TAXI
12.16	220761220761000	50368 - NONGOMA TO USUTHU		
			EFT INTO R66, AT ESIGANGENI AREA TURN RIGI D, LOAD AND RETURN ALONG THE FORWARD R	HT TO D1821 TO PHANGODE, TURN RIGHT INTO
12.17		51383 - NONGOMA TO MAHHASHINI	S, LOAD AND REPORT ALONG THE FORWARD R	
	(R) ALONG ROAI R618 AND PROC	D R66. AT MSHANELO AREA TÙRN (L EED TO MAHHASHINI AREA TURN (L	MAIN ROAD AND TAKE (L) ALONG ROAD R618 T .) ON ROAD D1817 TO ESIQOKOLWENI AREA ANI .) ALONG ROAD D1820 WHERE COMMUNITY RAP ROUTE (PICK AND DROP IS MADE ALL THE WAY	
12.18	220761220761001	51385 - NONGOMA TO NJOKWE		
		NG D 1860 TO MADUMA AREA AND F	LONG ROAD R618 TO ESIPHAMBANWENI, TURN REACH ROAD D1859 TURN LEFT VIA KWA-VILANI	LEFT ALONG ROAD P234. AT NGXONGWANE AREA, E RETURNING BACK TO ROAD R618 BACK TO
	ALTERNATIVEL NONGOMA OR T	Y, ALONG THE ROAD P234 AT NGOX URN LEFT ALONG ROAD D1803 VIA	NGWANE AREA, TURN RIGHT ALONG ROAD D18 ESIXENI AREA TO NJOKWE COMMUNITY TAXI S	313 TO ESIBONELO AREA, AND RETURN TO TOP AND RETURN ALONG THE SAME ROUTE.
		TURN RIGHT ALONG ROAD D1814 V	NGWANE AREA, PROCEED TO NJOKWE AREA W /IA SINQANDA, ESHESHI AND JOIN ROAD D1815	
12.62	(PICK AND DROF	WILL BE MADE ALL THE WAY).	YAWO AREA, TURN LEFT ALONG ROAD D1815 T	TO SOVANE AND RETURN ALONG THE SAME ROAD.
12.19	FROM NONGOM LEFT ALONG P2	34, AND PASS EKUTHOKOZENI (PIC MKHUZE MAIN ROAD AND TURN LEI	K-UPS IS MADE SUBJECT TO CONDITION 5 BEL	AKE RIGHT ALONG R618 AT SIPHAMBANWENI, TURN OW), PROCEED ALONG P234 TO N2 AND CROSS LOAD AND LOAD RETURN ALONG THE FORWARD
12.20	2207612207J5100	50360 - NONGOMA TO VRYHEID		
42.04	TURN LEFT INTO	R69, PROCEED ALONG TO VRYHEI	3, PROCEED ALONG R618 TO NGOME (DROP CA D TAXI RANK. OFFLOAD, LOAD AND RETURN AL	N BE MADE ONLY), PROCEED ALONG R618 AND ONG FORWARD ROUTE IN REVERSE.
12.21		050372 - NONGOMA TO HLABISA		
	FROM NONGOM	A TO HLABISA AND RETURN		



transport Department:

Province of KwaZulu-Natal

GAZETTE LGKZNG39-2020-JAN

**REGION: ALL** 

12.22 22076I2207XJ10050363 - NONGOMA TO EMPANGENI

Transport

FROM NONGOMA TAXI RANK TURN LEFT TO THE MAIN ROAD AT THE JUNCTION TURN RIGHT ALONG R618, AND PASS ALONG BUXEDEN AND HLABISA (NO PICK AND DROP MADE), PROCEED TO MATUBATUBA, AT THE N2 JUNCTION, TURN RIGHT INTO N2 AND PROCEED TO RICHARDS BAY (DROP IS MADE, NO PICK UPS). PROCEED ALONG R34 TO EMPANGENI AND DROP OFF ONLY PASSENGERS AT 'B' RANK AND PROCEED TO 'A' RANK. OFF-LOAD, LOAD AND RETURN ALONG THE FORWARD ROUTE IN REVERSE.

ALTERNATIVE ROUTE FROM NONGOMA TAXI RANK, TURN RIGHT ALONG R66 AND PASS ULUNDI (NO PICK OR DROP) AND PROCEED TO MELMOTH ALONG R66 AND DROP WILL BE MADE ONLY. PROCEED ALONG R34 TO INDUNDULU (DROP ONLY), AND PROCEED ALONG R34 TO EMPANGENI. OFFLOAD AND LOAD AT EMPANGENI 'A' RANK AND RETURN ALONG THE FORWARD ROUTE IN REVERSE.

12.23 22076I2209QU10151384 - NONGOMA TO MANDENI

> FROM NONGOMA TAXI RANK TURN (R) JOINING ROAD R66 TO ULUDI, NO PICK-UP. PROCEED TO THE JUNCTION, TURN (L) AND PROCEED TO MELMOTH (DROP CAN BE MADE, NO PICK-UP) AND PROCEED ALONG THE SAME ROAD BUT RETURN TO BE R34 TO NDUNDULE WHERE THE ROAD BECOME R66 AND REACH ESHOWE, (DROP OFF IS MADE NO PICK-UP) AND PROCEED TO GINGINDLOVU AND TURN (R) ALONG RD R102 TO DARNAL. TURN (R) TO ROAD R258 VIA AMATIKULU DROP OFF NO PICK UPS AND PROCEED TO ISITHEBE ON THE SAME ROAD, OFF LOADING IS MADE AND PROCEED TO MANTEN TO MANY AWATIKULU DROP OFF NO PICK UPS AND PROCEED TO ISITHEBE ON THE SAME ROAD, OFF LOADING IS MADE AND PROCEED TO MANTEN TO MANTEN TO THE DAVID AND THE DA PROCEED TO MANDENI TAXI RANK WHERE PASSENGERS WILL BE PICKED UP IN RETURN TRIP

		transport			GAZETTE
9		Department:			LGKZNG39-2020-JAN
4	ALLER SALE	Transport <b>Province of KwaZulu-Natal</b>			REGION: ALL
1)	Application Nun	nber: APP0120642	2)		Gazette Number: LGKZNG39-2020-JAN
3)	Applicant: SL M		4)		Applicant Address:
<i>'</i>	ID NO. 72091557 Association: CA	777089 TOR-MANOR TAXI ASSOCIATION	,		P.O BOX 39 BERGVILLE
					3350
5)	Existing Licence ID NO. NOT APP	e <b>Holder:</b> NOT APPLICABLE <sup>2</sup> LICABLE	6)		Existing Licence Holder Address: NOT APPLICABLE
7)	Type of applicat	tion: NEW OPERATING LICENCE	8)		Operating Licence Number: NOTAVAILABLE
9)	Vehicle Type: M	INIBUS	10	)	1 X 14 (SEATED) + 0 (STANDING)
11)	Region: DURBA	N CENTRAL			
12.1	21004R21004R0	0047727 - CATO MANOR TO DURBAN			
	ROUTE 2				
	INWARD JOURN	EY . 70 (DURBAR ROAD) CATO MANOR TO DURBA			
		· ·			S ROAD, LEFT INTO BELLAIR ROAD, RIGHT INTO JAN SMUTS
	HIGHWAY, LEFT THE N3, LEFT IN ROAD, INTO WE	INTO BRICKFIELD ROAD, LEFT INTO RANDLES TO AN OFF-RAMP T BEREA ROAD NORTH, RIG	S ROAD, LEFT INTO SHT INTO BOTANIC	) AN GA	S ROAD, LEFT INTO BELLAIR ROAD, RIGHT INTO JAIN SMUTS I ONRAMP TO THE WESTERN FREEWAY (N3), EASTBOUND, ALONG RDENS ROAD, LEFT INTO BEREA ROAD SOUTH, INTO BEREA RIGHT INTO VICTORIA STREET TO THE END OF POINT ON VICTORIA
	BEREA ROAD IN LEFT INTO CAN	.70 ON DUNBAR ROAD ALONG DUNBAR ROAD, ITO WEST STREET OR INTO GALE STREET, RIG DNGATE ROAD AND PROCEED TO CANONGATI	GHT INTO MOORE E SOUTH TAXI RAI	ROA NK}	DAD INTO FRANCOIS ROAD, LEFT INTO UMBILO ROAD [RIGHT INTO ND, LEFT INTO WARWICK AVENUE {ALONG WARWICK AVENUE, OR {RIGHT INTO WEST STREET}] - LEFT INTO FIELD STREET, LEFT RIA STREET OPPOSITE SOLDIERS WAY BUS RANK.
	RESTRICTED FF	ROM PICKING UP ALONG BEREA ROAD SOUTH	AND WEST STREE	ΞT	
12.2	21004R21004R0	0047783 - DURBAN METRO TO DURBAN METRO	D		
	INWARD JOURN FROM RANK NO	EY .70 (DUNBAR ROAD) CATO MANOR TO DURBAI	N (CANONGATE SO	сл	H TAXI RANK)
	HIGHWAY, LEFT ALONG THE N3,	INTO BRICKFIELD ROAD, LEFT INTO RANDLES LEFT INTO AN OFF-RAMP TO BEREA ROAD NO	S ROAD, LEFT INTO DRTH, ALONG BER	D AN EA F	S ROAD, LEFT INTO BELLAIR ROAD, RIGHT INTO JAN SMUTS I ON-RAMP TO THE WESTERN FREEWAY, (N3), EASTBOUND, (N3), ROAD NORTH, INTO OLD DUTCH ROAD, RIGHT INTO MARKET THE END POINT AT CANONGATE SOUTH TAXI RANK.
	RETURN JOURN FROM CANONG	IEY ATE ROAD SOUTH TAXI RANK (DURBAN) TO ST	TARTING POINT: R	ANK	NO:70 (DURBAR ROAD) CATO MANOR.
	ROAD, RIGHT IN				AN OFF-RAMP TO BRICKFIELD ROAD, LEFT INTO BRICKFIELD /IGGINS ROAD, LEFT INTO DUNBAR ROAD, ALONG DUNBAR ROAD
	RETURN JOURN FROM VICTORIA	IEY \STREET TAXI STOP TO STARTING POINT: RAM	NK NO:70 (DUNBAF	R RC	DAD) CATO MANOR.
	CANONGATE RO RIGHT INTO JAN	DAD, INTO THE WESTERN FREEWAY (N3) WEST	TBOUND, LEFT INT	TO A	TO RUSSEL STREET, LEFT INTO LEOPOLD STREET, INTO N OFF-RAMP TO BRICKFIELD ROAD, LEFT INTO BRICKFIELD ROAD, S ROAD, LEFT INTO DUNBAR ROAD, ALONG DUNBAR ROAD AND
12.3	FROM RANK NO LEFT INTO UMK ROAD, AND PRO HIGHWAY, LEFT ALONG THE N3,	UBAAN DRIVE, RETURN ALONG UMKUBAAN DF DCEED ALONG BELLAIR ROAD TO THE RANK O INTO BRICKFIELD ROAD, LEFT INTO RANDLES	ROSS OVER BOOT RIVE, RIGHT INTO IN BELLAIR ROAD, S ROAD, LEFT INTO	H RO RIDO AND O AN	E SOUTH) DAD, INTO RIDGE VIEW ROAD, LEFT INTO SUNDERLAND ROAD, JE VIEW ROAD, RIGHT INTO BOOTH ROAD, LEFT INTO BELLAIR D PROCEED ALONG BELLAIR ROAD, RIGHT INTO JAN SMUTS I ON-RAMP TO THE WESTERN FREEWAY (N3), EASTBOUND, H ROAD, RIGHT INTO MARKET STREET, RIGHT INTO LEOPOLD
		REET, RIGHT INTO VICTORIA STREET TO THE			EA ROAD, INTO WEST STREET, LEFT INTO FIELD STREET, LEFT RIA STREET OPPOSITE SOLDIERS WAY BUS RANK AND RETURN
	FROM PICK UP I CANONGATE RO RIGHT INTO JAN	DAD INTO THE WESTERN FREEWAY (N3), WEST	EEN STREET, RIGH TBOUND, LEFT INT	IT IN TO A	DAD) CATO MANORS. TO RUSSEL STREET, LEFT INTO LEOPOLD STREET, INTO N OFF-RAMP TO BRICKFIELD ROAD, LEFT INTO BRICKFIELD, S ROAD, LEFT INTO DUNBAR ROAD, ALONG DUNBAR ROAD AND
		EET, RIGHT INTO MOORE ROAD, LEFT INTO WA ANONGATE SOUTH TAXI RANK] AND RETURN A		[ALC	ONG WARWICK AVENUE, LEFT INTO CANONGATE ROAD AND
	AN OFF-RAMP T RIDGE VIEW RO	O BRICKFIELD ROAD, RIGHT INTO JAN SMUTS	HIGHWAY, LEFT I	NTO VE, I	REEWAY N3, WESTBOUND, LEFT INTO CANONGATE ROAD, INTO BELLAIR ROAD PROCEED LEFT INTO BOOTH ROAD, LEFT INTO RETURN ALONG UMKUBAAN DRIVE, RIGHT INTO RIDGE VIEW ON DUNBAR ROAD.

M.			<b>•</b> • <b></b>
		transport	GAZETTE
Q.		Department:	LGKZNG39-2020-JAN
		Transport	REGION: ALL
	SASHE	Province of KwaZulu-Natal	REGION: ALL
12.4	21004R21004R0	0049190 - DURBAN METRO TO DURBAN ME	IRO
	INTO THE N3, W	S WAY TAXI RANK, RIGHT INTO FIELD STRE	ET, LEFT INTO LEOPOLD STREET, ALONG LEOPOLD STREET, INTO CANNONGATE ROAD, RAMP TO THE N2, ALONG THE N2, LEFT INTO INANDA ROAD OFF RAMP, LEFT INTO INANDA ER ANY OF THE ABOVE ROUTES.
12.5	239GUT2001840	0047779 - PUTNEY PLACE (ENSIMBINI) TO I	URBAN TAXI RANK
	ENSIMBINI (PUT	NEY PLACE) TO DURBAN (VICTORIA STREE	TTAXI STOP).
	INTO BOROUGH INTO BRICKFIEL INTO AN OFF-RA	I ROAD, LEFT INTO DUNBAR ROAD, RIGHT LD ROAD, LEFT INTO RANDLES ROAD, LEFT AMP TO BEREA ROAD NORTH, RIGHT INTO NTO FIELD STREET, LEFT INTO QUEENS ST	IBIAN AVENUE AND PUTNEY PLACE/STAFFORD CRESCENT, ALONG NUBIAN AVENUE, LEFT NTO WIGGINS ROAD, LEFT INTO BELLAIR ROAD, RIGHT INTO JAN SMUTS HIGHWAY LEFT INTO AN ON-RAMP TO THE WESTERN FREEWAY (N3)EASTBOUND, ALONG THE N3, LEFT BOTANIC GARDENS ROAD, LEFT INTO BEREA ROAD SOUTH, INTO BEREA ROAD INTO WEST REET, RIGHT INTO VICTORIA STREET TO THE END POINT OF VICTORIA STREET OPPOSITE
	ALTERNATIVE		
	RIGHT INTO BO BEREA ROAD IN LEFT INTO CAN INTO QUEEN ST JOURNEY - FRC NUBIAN AVENU RIGHT INTO WIO BEREA ROAD N	ROUGH ROAD, RIGHT INTO DUNBAR ROAD ITO WEST STREET OR INTO GALE STREET ONGATE ROAD AND PROCEED TO CANONO REET, RIGHT INTO VICTORIA STREET TO T IM ENSIMBINI (PUTNEY PLACE) TO DURBAH E AND PUTNEY PLACE/STAFFORD CRESCE GGINS ROAD, LEFT INTO AN ON-RAMP TO T	JBIAN AVENUE AND PUTNEY PLACE/STAFFORD CRESCENT, ALONG NUBIAN AVENUE, LEFT INTO BOOTH ROAD, INTO FRANCOIS ROAD, LEFT INTO UMBILO ROAD (RIGHT INTO RIGHT INTO MOORE ROAD, LEFT INTO WARWICK AVENUE {ALONG WARWICK AVENUE, SATE SOUTH TAXI RANK} OR RIGHT INTO WEST STREET; LEFT INTO FIELD STREET, LEFT HE END POINT ON VICTORIA STREET OPPOSITE SOLDIER'S WAY BUS RANK. INWARD (CANONGATE SOUTH TAXI RANK)FROM THE STARTING POINT AT THE INTERSECTION OF NT, ALONG NUBIAN AVENUE, LEFT INTO BOROUGH ROAD, LEFT INTO DUNBAR ROAD, HE WESTERN FREEWAY(N3), EASTBOUND, ALONG THE N3, LEFT INTO AN OFF-RAMP TO MARKET ROAD, RIGHT INTO LEOPOLD STREET, INTO CANONGATE ROAD AND PROCEED NK.
	RESTRICTED F	ROM PICKING UP ALONG BEREA ROAD SOU	TH AND WEST STREET.
	RETURN		
	WESTBOUND LE ROAD, RIGHT IN END POINT AT T	EFT INTO AN OFF-RAMP TO BRICKFIELD RC	MBINI (PUTNEY PL.) INTO CANONGATE ROAD, INTO THE WESTERN FREEWAY, (N3), AD, LEFT INTO BRICKFIELD ROAD, RIGHT INTO JAN SMUTS HIGHWAY, LEFT INTO BELLAIR JAD, RIGHT INTO BOROUGH ROAD, RIGHT INTO NUBIAN AVENUE AND PROCEED TO THE ID PUTNEY PLACE AND STAFFORD CRESCENT. O STARTING POINT: ENSIMB.
12.6	KZPRERC27162	78 - CATO MANOR TO ALBERT LUTHULI HO	SPITAL
	CRESCENT, LEF ZWELABASHA F UMKHUMBANE MNGOMEZULU, ROAD, RIGHT T CRESCENT, RIG	TT O REDMOR ROAD, RIGHT TO BOWOOD ROAD AND RETURN ON ZWELABASHA ROAI DRIVE AND RETURN ON UMKHUBANE DRIV LEFT TO RIDGEVIEW ROAD, LEFT TO BOTT O SUNDERLAND ROAD, RIGHT TO BRAMCC SHIT TO GRANBY PLACE, RETURN ON THE (	INDERLAND ROAD, RIGHT TO HOPEWELL ROAD, RIGHT TO LEY ROAD, LEFT TO BOWOOD CRESCENT, LEFT TO UPHILL ROAD, LEFT TO UMKHUMBANE DRIVE, RIGHT TO , RIGHT TO UMKHUMBANE DRIVE, RIGHT TO TUTU MNGADI CIRCLE, RIGHT TO E, LEFT TO RIDGEVIEW ROAD, RIGHT TO RUSSEL MNGOMEZULU AND RETURN ON RUSSEL II DLADLA ROAD, RETURN ON THE CIRCLE OF BOTHI DLADLA ROAD, LEFT TO RIDGEVIEW TE ROAD, RIGHT TO SUNDERLAND ROAD, LEFT TO AUM ROAD, RIGHT TO BOWOOD IRCLE OF GRANBY CRESCENT, LEFT TO BOWOOD ROAD, LEFT TO AUM ROAD, LEFT TO ROAD, LEFT TO NIGELA ROAD TO ALBERT LUTHULI TAXI RANK AND RETURN ON THE
12.7	KZPRERC27163	27 - CATO MANOR TO PINETOWN	
			TO WIGGENS ROAD, LEFT TO BELLAIR ROAD, LEFT TO JAN SMUTHS AVENUE, LEFT TO ST SSENGERS, LEFT TO MOODIE STREET, RIGHT TO HILL STREET TAXI RANK.
	RETURN ROUTE	E	
			I, LEFT TO CHAPEL STREET, RIGHT TO CROMPTON ROAD INTO M13, OFF-RAMP TO M13, LEFT TO DUNBAR ROAD AND PROCEED TO RANK NO. 70 IN CATO MANOR.

J         Applicatie         MP SELE         J           3)         Application:         KWANGWANASE         KWANGWANASE         KWANGWANASE           5)         Existing Licence Holder:         NOT APPLICABLE         Signal         Signal           6)         Existing Licence Holder:         NOT APPLICABLE         Signal         Signal           7)         Type of application:         NEW OPERATING LICENCE         Signal         Operating Licence Number: LKNKZN0125761           9)         Vehicle Type:         NUMKHANYAKUDE         10         1 X 14 (SEATED) + 0 (STANDING)           11         Region:         UMKHANYAKUDE         10         1 X 14 (SEATED) + 0 (STANDING)           121         Z2079A2207XJ10052192 - KWANGWANASE TO EMPANGENI         TOD STANGHT OF TO EMPELINDABA CYCLE AND CONTINUE TO RS225, PASS SKHEMELE ADD PONGOL RIVER, PASS MAUMAUW BOOM ATE PASS BHAMALAH OFEL, PASS MULLAUWE PASS MULA VIA MORAME, PASS NEELEMISTRAGHT TO SAULET TO SAULAN WANKARYANASE STANGHT NO NEELE PASS NUMALIA HOTEL, PASS MULA, VIA MORAME, PASS NEELEMISTRAGHT NO SAULET TO SAULAN WANKARYANASE TO STRAGHT TO THE SAULA SUBSCI TO JAZ2171 J02211 PASS NAUMAUKARYANASE STANGHT NUMANASE TO STRAGHT TO HELE, PASS MULANAWE, PASS NEELEMISTRAGHT NO NEELE PASS DIALIN, NIKONKONI, TURN LEFT TO SAULAN WANKARYANANASE PARAMANA LURIN INTO R2261 PASS J021N, NIKONKONI, TURN LEFT TO SAULAN TO ANAWANKARYANANASE PASS BAALAH AND RETURN TO THE SAULE PASS SAULANA NUELET TO SAULANA MORAMERIANA NAD PROCEED STRAGHT TO PARAMANANA PASS MULANA MAND PROTA           122			<b>transport</b> Department: Transport Province of KwaZulu-Natal		<b>GAZETTE</b> LGKZNG39-2020-JAN REGION: ALL		
Di No. 6203098917080         P Ó B DX 6522           Association: KWANANGWANASE TAXI ASSOCIATION         KVANAGWANASE           5)         Existing Licence Holder: NOT APPLICABLE         3973           5)         Existing Licence Holder: NOT APPLICABLE         3973           6)         Existing Licence Holder Address: NOT APPLICABLE         NOT APPLICABLE           7)         Type of application: NEW OPERATING LICENCE         8)         Operating Licence Number: LKNKZN0125761           9)         Vehicle Type: MINIBUS         10)         1 X 14 (SEATED) + 0 (STANDING)           11         Region: UMKHANYAKUDE         10)         1 X 14 (SEATED) + 0 (STANDING)           12.1         22079420710502102         KWANGWANASE TO EMPARIMENT OFFELINDAA CYCLE AND CONTINUE TO RES25, PASS SINCHON; TURIN LEFT TO SOUTH STRAIGHT TO THE SECOND ROBOT, TURIN LEFT TO RES25, PASS SINCHON; TURIN LEFT TO SOUTH STRAIGHT ND RUE TO RES27, TO SOUTH STRAIGHT ND RUE TO THE SECOND ROBOT, TURIN LEFT TO RES27, PASS SINCHON; TURIN LEFT TO SAME ROUTE.           12.2         22079420702014         KWANGWANASE TO INKUZE         SOUTH STRAIGHT ND RUE RES27 STRAIGHT TO CALE AND CONTINUE TO RES27, STRAIGHT TO SAME ROUTE.           12.2         2207942002014         KWANGWANASE TO INKUZE         SOUTH STRAIGHT ND RUE RES27           12.2         2207942002014         KWANGWANASE TO INKUZE         SOUTH STRAIGHT ND RUE RES27, STRAIGHT TO SAME ROUTE.           12.2	1)	Application Nun	nber: APP0120644	2)	Gazette Number: LGKZNG39-2020-JAN		
Existing Licence Holder: NOT APPLICABLE         Existing Licence Holder Address: NOT APPLICABLE           7) Type of application: NEW OPERATING LICENCE         8) Operating Licence Number: LKNKZN0125761           9) Vehicle Type: MINIBUS         10) 1 X 14 (SEATED) + 0 (STANDING)           111 Region: UMKHANYAKUDE         10) 1 X 14 (SEATED) + 0 (STANDING)           12.1         22079A2207XJ10052192 - KWANGWANASE TO EMPANGENI         FROM KWANGWANASE WE TAKE R225 WEST ROAD, STRAIGHT TO EPHELINDABA CYCLE AND CONTINUE TO R522/1 TO JODIM PASS NKOKONI, TURN LEFT TO SOLICIA RIVER, PASS MULANUK BOOK GATE PASS HAMBANAAA AND TURN LEFT TO R522/1 TO JODIM PASS NKOKONI, TURN LEFT TO SOLICIA, TURN RIGHT TO R102, WE CO STRAIGHT TO THE SECOND R0BOT, TURN LEFT, TAKE R60HT TO TANNER ROAD, STRAIGHT TO THE SECOND R0BOT, TURN LEFT, TAKE R60HT TO TANNER ROAD, STRAIGHT TO THE SECOND R0BOT, TURN LEFT, TAKE R60HT TO RANKER ROAD, STRAIGHT TO PHELINDABA CYCLE, TAKE R5225 WEST, PASS SCABAZINI, PASS SIZURIN TO SANGUZE TAXI RANK AND RETURN ON THE SAME ROUTE.           12.2         22079A22077210052193 - KWANGWANASE TO INKUZZE         FROM KWANGWANASE TAXI RANK WE TAKE R225 WEST ROAD, STRAIGHT TO PHELINDABA CYCLE, WE TAKE R5225 WEST, PASS SCABAZINI, PASS SIKHEMELLE, PASS MWANKAW, MAMARA ET ON INKUZZE         FROM KWANGWANASE TAXI RANK AND RETURN ON THE SAME ROUTE.           12.4         22079A2207240005219 - KWANGWANASE TO SIKHEMELLE         FROM KWANGWANASE TAXI RANK WE TAKE R225 WEST ROAD, PASS PHELINDABA CYCLE, WE TAKE R5225 STRAIGHT TO SCABAZINI, PASS SIKHEMELLE PASS MWANAWAWA BAMANANA PASE TO SIKHEMELLE           12.4         22079A22073400052195 - KWANGWANASE TO SIKHEMELELE           12.4	3)	ID NO. 62030958	317080	4)	P O BOX 652		
<ul> <li>9) Vehicle Type: MINIBUS</li> <li>10) 1 X 14 (SEATED) + 0 (STANDING)</li> <li>11) Region: UMKHANYAKUDE</li> <li>12.1 22079A207XJ10052192 - KWANGWANASE TO EMPANGENI</li> <li>12.7 FROM KWANGWANASE WE TAKE R225 WEST ROAD, STRAIGHT TO EPHELINDABA CYCLE AND CONTINUE TO R522/5, PASS SKHEMELE STRAIGHT TO THE SECOND R060/T, TUNN LEFT, TAKE R0HT TO TANKER R0AD, TURN LEFT TO SAME R0UTE.</li> <li>12.2 2079A2077Z10052193 - KWANGWANASE TO MKUZE</li> <li>13.2 2079A2077Z10052193 - KWANGWANASE TO MKUZE</li> <li>14.3 2079A2077Z10052193 - KWANGWANASE TO MKUZE</li> <li>14.4 2079A2077Z10052193 - KWANGWANASE TO MKUZE</li> <li>15.3 2079A2077Z00052193 - KWANGWANASE TO MKUZE</li> <li>14.4 2079A2077Z00052193 - KWANGWANASE TO INGWAVUMA</li> <li>14.4 2079A2077A00052194 - KWANGWANASE TO INGWAVUMA</li> <li>14.5 2079A2077A00052194 - KWANGWANASE TO INGWAVUMA</li> <li>14.6 FROM KWANGWANASE TAN RANK WE TAKE R22/5 WEST ROAD, STRAIGHT TO PHELINDABA CYCLE. WE TAKE R522/5 WEST, PASS SCABAZINI, PASS MAKWAKWA, BIMANGANAA AND PROCEED STRAIGHT INGWAVUMA R0PAD, PASS NTABEYENGWE TO INGWAVUMA TAM AND PROCEED STRAIGHT TO NORAVUMA R0PAD, PASS NTABEYENGWE TO INGWAVUMA TAM AND R0PAD, PASS TABEYENGWE TO INGWAVUMA TAM AND R0PAD, PASS TABEYENGWE TO INGWAVUMA TAM AND R0PAD, PASS TABEYENGWE TO INGWAVUMA TAM AND R0PAD, PASS TANGOMENI, PASS NONDWAYIZA, PASS PHELINDABA CYCLE, PROCEED STRAIGHT TO R522/5, PASS SCABAZINI, PASS TAXI RANK WE TAKE R225 WEST ROAD, PASS ZANGOMENI, PASS NONDWAYIZA, PASS PHELINDABA CYCLE, PROCEED STRAIGHT TO R522/5, PASS SCABAZINI, PASS MLAMAGWANASE TO EPHONDWENI</li> <li>12.6 22079A2079A00052195 - KWANGWANASE TO EPHONDWENI PASS PHELINDABA CYCLE, PROCEED STRAIGHT TO R522/5, PASS SCABAZINI, PASS MLAMANGA HIGH SCHOOL PASS SANGOMENI, PASS NONDWAYIZA, PASS PHELINDABA CYCLE, PROCEED STRAIGHT TO R522/5, PASS SCABAZINI, PASS MLAMAGWANASE TO PHONDWENI</li> <li>12.6 22079A2079A00052196 - KWANGWANASE TO EPHONDWENI</li> <li>12.7 220</li></ul>	5)			6)	Existing Licence Holder Address:		
<ul> <li>11) Region: UMKHANYAKUDE</li> <li>12.0279A2207X10052192 - KWANGWANASE TO EMPANGENI</li> <li>12.1 22079A2207X110052192 - KWANGWANASE TO EMPANGENI</li> <li>12.1 22079A2207X110052192 - KWANGWANASE TO EMPANGENI</li> <li>12.2 2019A2207X110052193 - KWANGWANASE TO EMPANGENI</li> <li>12.2 2019A2207X110052193 - KWANGWANASE TO MKUZE</li> <li>12.2 2019A2207X10052193 - KWANGWANASE TO MKUZE</li> <li>12.3 2019A2207X10052193 - KWANGWANASE TO MKUZE</li> <li>12.4 2019A2207X20052193 - KWANGWANASE TO MKUZE</li> <li>12.2 2019A2207X20052193 - KWANGWANASE TO MKUZE</li> <li>12.3 2019A2207X20052193 - KWANGWANASE TO MKUZE</li> <li>12.4 2019A2207X0052193 - KWANGWANASE TO MKUZE</li> <li>12.2 2019A2207X0052193 - KWANGWANASE TO MKUZE</li> <li>12.3 2019A2207A0052194 - KWANGWANASE TO IMGWAVMA</li> <li>12.4 22079A207300052195 - KWANGWANASE TO IMGWAVMA</li> <li>12.4 2019A22079A0052195 - KWANGWANASE TO SKHEMELELE</li> <li>12.5 20297A22079A0052195 - KWANGWANASE TO SKHEMELELE</li> <li>12.6 2019A22079A0052195 - KWANGWANASE TO MEAWANA</li> <li>12.6 2019A22079A0052195 - KWANGWANASE TO MEAWANA</li> <li>12.6 2019A22079A0052195 - KWANGWANASE TO MEAWANA</li> <li>12.7 2019A22079A0052195 - KWANGWANASE TO MARAWANA</li> <li>12.8 2</li></ul>	7)	Type of applicat	tion: NEW OPERATING LICENCE	8)	Operating Licence Number: LKNKZN0125761		
<ul> <li>12.1 22079A2207XJ10052182 - KWANGWANASE TO EMPANGENI</li> <li>12.1 72079A2207XJ10052182 - KWANGWANASE TO EMPANGENI</li> <li>12.1 72079A22077XJ10052182 - KWANGWANASE TO EMPANGENI</li> <li>12.2 72079A22077XJ10052183 - KWANGWANASE TO ADD STRAIGHT TO EPHELINDABA CYCLE AND CONTINUE TO R5225, PASS SKHELE AND SOUR AT EPASS BANAMANANA AND TURI LEFT TO R5221 TO JOZNI PASS NKOKONI, TURN LEFT TO SOUTH, STRAIGHT TO SAME ROUTE.</li> <li>12.2 2079A22077XJ10052183 - KWANGWANASE TO MKUZE</li> <li>12.2 2079A22077XJ0052183 - KWANGWANASE TO MKUZE</li> <li>12.3 FROM KWANGWANASE TAXI RANK WE TAKE R225 WEST ROAD, STRAIGHT TO PHELINDABA CYCLE, TAKE R5225 WEST, PASS SCABAZINI, PASS MAKWAKWA, PASS BHAMBANANA, TURN INTO R2251 PASS JOZINI, NKONKONI, TURN LEFT INTO NZ SOUTH, DRIVE 12KI LEFT TITO MKUZE TAXI RANK AND FARCE RANGE YAMAGWANASE TO JINGWAVUMA</li> <li>12.3 22079A22079A00052194 - KWANGWANASE TO JINGWAVUMA</li> <li>12.4 22079A22079A00052194 - KWANGWANASE TO JINGWAVUMA</li> <li>12.4 22079A22079A00052195 - KWANGWANASE TO SKHEMELELE</li> <li>12.5 22079A22079A00052195 - KWANGWANASE TO SKHEMELELE</li> <li>12.6 22079A22079A00052195 - KWANGWANASE TO SKHEMELELE</li> <li>12.6 22079A22079A00052195 - KWANGWANASE TO THANGE YASS NABA CLINIC, OPHONDWENI MARKET, DIRECT AND RETURN OT THE SAME ROUTE</li> <li>12.6 22079A22079A00052195 - KWANGWANASE TO THENDON TO SCHEME ROUTE</li> <li>12.6 22079A22079A00052196 - KWANGWANASE TO MBAZYANA</li> <li>12.6 22079A2079A00052197 - KWANGWANASE TO MBAZYANA</li> <li>12.7 22079A22079A00052197 - KWANGWANASE TO MBAZYANA</li> <li>12.8 22079A2</li></ul>	9)	Vehicle Type: M	IINIBUS	10)	1 X 14 (SEATED) + 0 (STANDING)		
<ul> <li>FROM KWANGWANASE WE TAKE R22/5 WEST ROAD, STRAIGHT TO EPHELINDABA CYCLE AND CONTINUE TO R52/2, PASS BAKUNALUWA BOOM GATE PASS BHAMBANANA AND TURN LEFT TO R52/1 TO J20/11 PASS MKCKOMI, TURN LEFT TO PASS MKURLWAL PASS MKURLWAL PASS MKURLWAL PASS MTUBA. VIA MBONAMBI, PASS MKCKOMI, TURN LEFT TO PANDE ROUTE.</li> <li>12.2 2079A2207710052193 - KWANGWANASE TO MKUZE</li> <li>FROM KWANGWANASE TAXI RANK WE TAKE R22/5 WEST ROAD, STRAIGHT TO PHELINDABA CYCLE, TAKE R52/15 WEST, PASS SCABAZINI, PSKHEMELELE, PASS MAKWAKWA, PASS BHAMBANANA, TURN INTO R22/61 PASS JOZINI, NKONKONI, TURN LEFT INTO N2 SOUTH, DRIVE 12KI LEFT INTO MKUZE TAXI RANK AND BETURN ON THE SAME ROUTE.</li> <li>12.3 22079A2077200052194 - KWANGWANASE TO INGWAVUMA</li> <li>FROM KWANGWANASE TAXI RANK WE TAKE R22/5 WEST ROAD, PASS PHELINDABA CYCLE, WE TAKE R52/15 STRAIGHT TO SCABAZINI, PASS SKHEMELLE PASS MAKWAKWA, PASS BHAMBANANA, TURN INTO R22/61 PASS JOZINI, NKONKONI, TURN LEFT INTO N2 SOUTH, DRIVE 12KI LEFT INTO MKUZE TAXI RANK AND BETURN ON THE SAME ROUTE.</li> <li>12.4 22079A2079A00052194 - KWANGWANASE TO INGWAVUMA</li> <li>12.4 22079A2079A00052195 - KWANGWANASE TO SKHEMELELE</li> <li>FROM KWANGWANASE TAXI RANK WE TAKE R22/5 WEST ROAD, PASS PHELINDABA CYCLE, WE TAKE R52/25 STRAIGHT TO SCABAZINI, PASS MIAMANA AND PROCEED STRAIGHT INGWAVUMA ROPAD, PASS NONDWAYIZA, PASS PHELINDABA CYCLE, PROCE</li> <li>STRAIGHT TO THE SAME ROUTE.</li> <li>12.6 22079A2079A00052195 - KWANGWANASE TO SHEMELELE</li> <li>FROM KWANGWANASE TAXI RANK WE TAKE R22/5 WEST ROAD, PASS PHELINDABA CYCLE, PROCED STRAIGHT TO R52/5, PASS SCABAZINI, PASS MIAMA AND PROCEED STRAIGHT TO THE SAME ROUTE</li> <li>12.6 22079A20279A00052195 - KWANGWANASE TO FHONDWENI</li> <li>FROM KWANGWANASE TAXI RANK WE TAKE R22/5 WEST ROAD, PASS PHELINDABA CYCLE, PROCED STRAIGHT TO R52/5, PASS SCABAZINI, PASS MIAMANASE TO FHONDWENI</li></ul>	11)	Region: UMKHA	NYAKUDE				
<ul> <li>PONGOLA RIVER, PASS MALWALWA BOOM GATE PASS BHAMBANANA AND TURN LEFT TO BZ2/1 TO JOZINI PASS NKOKONI, TURN LEFT TO SOUTH, STRAIGHT TO TRUZ, PASS BADAL PARS PASS HULBALWA. BROXAME, PASS MULBALWA MBONAME, PASS NSELEDI STRAIGHT TO ANNE ROAD, TURN ICHT TO RIQZ, WE GO STRAIGHT TO THE SECOND ROBOT, TURN LEFT TO TANNER ROAD, TURN LEFT TO BAND RETURN TO SAME ROUTE.</li> <li>22079A22077210052193 - KWANGWANASE TO IMKUZE</li> <li>FROM KWANGWANASE TAXI RANK WE TAKE R22/5 WEST ROAD, STRAIGHT TO PHELINDABA CYCLE, TAKE R52/5 WEST, PASS SCABAZIN, PINTO R22/51 PASS JOZINI, NKONKONI, TURN LEFT TO ZO SOUTH, DRIVE 12KI LEFT INTO MKUZE TAXI RANK AND RETURN ON THE SAME ROUTE.</li> <li>12.3 22079A22079400052194 - KWANGWANASE TO IMKUWA UMA THE SAME ROUTE.</li> <li>12.4 2207842079400052194 - KWANGWANASE TO SKHEME ROUTE.</li> <li>12.4 2207842079400052195 - KWANGWANASE TO SKHEMELELE</li> <li>FROM KWANGWANASE TAXI RANK WE TAKE R22/5 WEST ROAD, PASS PHELINDABA CYCLE, WE TAKE R52/5 STRAIGHT TO SCABAZINI, PASS SKHEMELELE PASS MAKWAKWA, BHAMBANANA AND PROCEED STRAIGHT INGWAVUMA ROPAD, PASS NTABEYENGWE TO INGWAVUMA TAY AND RETURN TO THE SAME ROUTE.</li> <li>12.4 2207842079400052195 - KWANGWANASE TO SKHEMELELE</li> <li>FROM KWANGWANASE TAXI RANK WE TAKE R22/5 WEST ROAD, PASS ZANGOMENI, PASS NONDWAYIZA, PASS PHELINDABA CYCLE, PROCE STRAIGHT TO R52/5, PASS SCABAZINI, PASS MILLIN AND SKHEMELELE AND RETURN TO THE SAME ROUTE.</li> <li>12.5 2207842079400052195 - KWANGWANASE TO IFHONDWENI</li> <li>FROM KWANGWANASE TAXI RANK WE TAKE R22/5 WEST ROAD, PASS PHELINDABA CYCLE, PROCEED STRAIGHT TO R52/5, PASS SCABAZINI, PASS MILLIN AND SKHEMELELE AND RETURN TO THE SAME ROUTE.</li> <li>12.6 2207842079400052196 - KWANGWANASE TO IMBAZWANA</li> <li>FROM KWANGWANASE TAXI RANK WE TAKE R22/5 WEST ROAD, PASS PHELINDABA CYCLE, PROCEED STRAIGHT TO R52/5, PASS SCABAZINI, PASS MILLIN, SKHEMELELE, TURN TO THE SAME ROUTE.</li> <li>12.6 2207842079400052196 - KWANGWANASE TO MBAZWANA</li> <li>FROM KWANGWANA</li></ul>	12.1	22079A2207XJ10	0052192 - KWANGWANASE TO EMPANGENI				
<ul> <li>FROM KWANGWANASE TAXI RANK WE TAKE R225 WEST ROAD, STRAIGHT TO PHELINDABA CYCLE, TAKE R52/5 WEST, PASS SCABAZINI, P. SKHEMELELE, PASS MAKWAKWA, PASS BHAMBANANA, TURN INTO R22/51 PASS JOZINI, NKONKONI, TURN LEFT INTO N/2 SOUTH, DRIVE 12ki LEFT INTO M/22 ET XXI RANK AND RETURN ON THE SAME ROUTE.</li> <li>12.3 22079A22079A00052194 - KWANGWANASE TO INGWAVUMA</li> <li>FROM KWANGWANASE TAXI RANK WE TAKE R22/5 WEST ROAD, PASS PHELINDABA CYCLE, WE TAKE R52/5 STRAIGHT TO SCABAZINI, PASS SHKELELE PASS MAKWAKWA, BHAMBANANA AND PROCEED STRAIGHT INGWAVUMA ROPAD, PASS NTABEYENGWE TO INGWAVUMA TA AND RETURN TO THE SAME ROUTE.</li> <li>12.4 22079A20079A00052195 - KWANGWANASE TO SKHEMELELE</li> <li>FROM KWANGWANASE TAXI RANK WE TAKE R22/5 WEST ROAD, PASS ZANGOMENI, PASS NONDWAYIZA, PASS PHELINDABA CYCLE, PROCE STRAIGHT TO R52/5, PASS SCABAZINI, PASS MTIKINI AND SKHEMELELE AND RETURN TO THE SAME ROUTE</li> <li>12.5 22079A20079A00052195 - KWANGWANASE TO EPHONDWENI</li> <li>FROM KWANGWANASE TAXI RANK WE TAKE R22/5 WEST ROAD, PASS NDBAC LINIC, OPHONDWENI MARKET, DIRECT AND RETURN USING THE SAME TO D1894, PASS NDBAC LINIC, OPHONDWENI MARKET, DIRECT AND RETURN USING THE SAME TAKE R22/5 WEST ROAD, VIA PHELINDABA CYCLE, RETURN LEFT TO R52/6, PASS SCABAZII SHANGWANASE TO MBAZWANA</li> <li>FROM KWANGWANASE TAXI RANK WE TAKE R22/5 WEST ROAD, VIA PHELINDABA CYCLE, RETURN LEFT TO R22/0, PASS NSALAMANGA HIGH VIA GENERAL OR GGAGASINI, NGUTSHANA PASS MLAMULA, MSELENI HOSPITAL, MBAZWANA TAXI RANK, DIRECT AND RETURN ON THE SAME</li> <li>12.6 22079A20079A00052197 - KWANGWANASE TO MANZENGWENYA</li> <li>FROM KWANGWANASE TAXI RANK WE TAKE R22/5 WEST ROAD, VIA PHELINDABA CYCLE, RETURN LEFT TO D249, STRAIGHT TO D1849, PA</li> <li>12.7 22079A22079A00052198 - KWANGWANASE TO MANZENGWENYA</li> <li>FROM KWANGWANASE TAXI RANK WE TAKE R22/5 WEST ROAD, PASS ZANGOMENI, KWA-NONDWAYIZA, PASS PHELINDABA CYCLE, TURN LER PAKE, D1058, PA</li> <li>12.8 22079A22079A00052198 - KWANGWANASE TO MANZENGWENYA</li></ul>		PONGOLA RIVE SOUTH, STRAIG JUNCTION, TUR AND RETURN TO	R, PASS MALWALWA BOOM GATE PASS BHAMBA HT N2, PASS MKUZE, PASS BABAYALAA HOTEL, N RIGHT TO R102, WE GO STRAIGHT TO THE SE O SAME ROUTE.	ANANA AND TURN LE PASS HLUHLUWE, F	EFT TO R522/1 TO JOZINI PASS NKOKONI, TURN LEFT TO N2 PASS MTUBA, VIA MBONAMBI, PASS NSELENI STRAIGHT N2 Y-		
<ul> <li>SKHEWELEE, PASS MAKWAKWA, PASS BHAMBANNAN, TURN INTO R22/51 PASS JOZINI, NKONKONI, TURN LEFT INTO N2 SOUTH, DRIVE 12KI LEFT INTO MKUZET XAXI RANK AND RETURN DO THE SAME ROUTE.</li> <li>22079A22079A00052194 - KWANGWANASE TO INGWAVUMA</li> <li>FROM KWANGWANASE TAXI RANK WE TAKE R22/5 WEST ROAD, PASS PHELINDABA CYCLE, WE TAKE R52/5 STRAIGHT TO SCABAZINI, PASS SKHEMELEE PASS MAKWAKWA, BHAMBANAN AND PROCEED STRAIGHT INGWAVUMA ROPAD, PASS NTABEYENGWE TO INGWAVUMA TAX AND RETURN TO THE SAME ROUTE.</li> <li>22079A22079A00052195 - KWANGWANASE TO SKHEMELELE</li> <li>FROM KWANGWANASE TAXI RANK WE TAKE R22/5 WEST ROAD, PASS ZANGOMENI, PASS NONDWAYIZA, PASS PHELINDABA CYCLE, PROCE STRAIGHT TO R52/5, PASS SCABAZINI, PASS MTKINI AND SKHEMELELE AND RETURN TO THE SAME ROUTE</li> <li>22079A2079A00052195 - KWANGWANASE TO EPHONDWENI</li> <li>FROM KWANGWANASE TAXI RANK WE TAKE R22/5 WEST ROAD, PASS PHELINDABA CYCLE, PROCEED STRAIGHT TO R52/5, PASS SCABAZINI, PASS MDEMA CLINIC, OPHONDWENI MARKET, DIRECT AND RETURN USING THE SAME</li> <li>22079A22079A00052195 - KWANGWANASE TO EPHONDWENI</li> <li>FROM KWANGWANASE TAXI RANK WE TAKE R22/5 WEST ROAD, PASS NDABA CLINIC, OPHONDWENI MARKET, DIRECT AND RETURN USING THE SAME</li> <li>22079A22079A00052197 - KWANGWANASE TO MBAZWANA</li> <li>FROM KWANGWANASE TAXI RANK WE TAKE R22/5 WEST ROAD, VIA PHELINDABA CYCLE, RETURN LEFT TO R22/0, PASS NSALAMANGA HIGH VIA GENERAL. OR EGAGASINI, NGUTSHANA, DEASS MLAMULA, MSELENI HOSPITAL, MBAZWANA TAXI RANK, DIRECT AND RETURN USING THE SAME</li> <li>12.6</li> <li>22079A22079A00052197 - KWANGWANASE TO MANZENGWENYA</li> <li>FROM KWANGWANASE TAXI RANK WE TAKE R22/5 WEST ROAD, VIA PHELINDABA CYCLE, RETURN LEFT TO R22/0, PASS NSALAMANGA HIGH VIA GENERAL. OR EGAGASINI, NGUTSHANA, LEFT TO D1894 PA</li> <li>12.7</li> <li>22079A22079A00052198 - KWANGWANASE TO MANZENGWENYA</li> <li>FROM KWANGWANASE TAXI RANK WE TAKE R22/5 WEST ROAD, PASS ZAMGOMENI, KWA-NONDWAYIZA, PASS PHELINDABA CYCLE, TURN</li></ul>	12.2	22079A22077Z10	0052193 - KWANGWANASE TO MKUZE				
<ul> <li>FROM KWANGWANASE TAXI RANK WE TAKE R22/5 WEST ROAD, PASS PHELINDABA CYCLE, WE TAKE R522/5 STRAIGHT TO SCABAZINI, PASS SKHEMELELE PASS MAKWAKWA, BHAMBANANA AND PROCEED STRAIGHT INGWAVUMA ROPAD, PASS NTABEYENGWE TO INGWAVUMA TAX AND PROTUET.</li> <li>12.4 22079A22079A00052195 - KWANGWANASE TO SKHEMELELE</li> <li>FROM KWANGWANASE TAXI RANK WE TAKE R22/5 WEST ROAD, PASS ZANGOMENI, PASS NONDWAYIZA, PASS PHELINDABA CYCLE, PROCE STRAIGHT TO R522/5, PASS SCABAZINI, PASS MTIKINI AND SKHEMELELE AND RETURN TO THE SAME ROUTE</li> <li>12.5 22079A22079A00052196 - KWANGWANASE TO EPHONDWENI</li> <li>FROM KWANGWANASE TAXI RANK WE TAKE R22/5 WEST ROAD, PASS PHELINDABA CYCLE, PROCEED STRAIGHT TO R522/5, PASS SCABAZINI, PASS MTIKINI AND SKHEMELELE AND RETURN TO THE SAME ROUTE</li> <li>12.6 22079A22079A00052196 - KWANGWANASE TO EPHONDWENI</li> <li>FROM KWANGWANASE TAXI RANK WE TAKE R22/5 WEST ROAD, PASS PHELINDABA CYCLE, PROCEED STRAIGHT TO R522/5, PASS SCABAZINI, SHASGWANA, MTIKINI, SKHEMELELE, TURN TO D1894, PASS NDABA CLINIC, OPHONDWENI MARKET, DIRECT AND RETURN USING THE SAME</li> <li>12.6 22079A22079A00052197 - KWANGWANASE TO MBAZWANA</li> <li>FROM KWANGWANASE TAXI RANK WE TAKE R22/5 WEST ROAD, VIA PHELINDABA CYCLE, RETURN LEFT TO R22/0, PASS NSALAMANGA HIGF VIA GENERAL OR EGAGASINI, NGUTSHANA, ASS MLAMULA, MSELENI HOSPITAL, MBAZWANA TAXI RANK, DIRECT AND RETURN ON THE SAME</li> <li>12.7 22079A20079A00052198 - KWANGWANASE TO MANZENGWENYA</li> <li>FROM KWANGWANASE TAXI RANK WE TAKE R22/5 WEST ROAD, PASS ZANGOMENI, KWA-NONDWAYIZA, PASS PHELINDABA CYCLE, TURN LE R22/0, PASS KOFI PRIMARY, VILANCE NSALAMANGA HIGH SCHOOL, PASS EGAGASINI, NGUTSHANA, LEFT TO D1849 PRAMATTINI, MAPHOYISENI, EMTHUZINI, PASS HLAHUAMBA STRAIGHT TO CHITHIMUZI AND MAZENGWENYA PRIMARY SCHOOL AND DIRECT RADIC PROVENI HASI STRAIGHT TO THE SAME ROUTE</li> <li>12.8 22079A22079A00052199 - KWANGWANASE TO EMFIHLWENI</li> <li>FROM KWANGWANASE TAXI RANK WE TAKE R22/5 WEST ROAD, TURN RIGHT INTO D1881, PASS SH</li></ul>		FROM KWANGWANASE TAXI RANK WE TAKE R22/5 WEST ROAD, STRAIGHT TO PHELINDABA CYCLE, TAKE R522/5 WEST, PASS SCABAZINI, PASS SKHEMELELE, PASS MAKWAKWA, PASS BHAMBANANA, TURN INTO R22/51 PASS JOZINI, NKONKONI, TURN LEFT INTO N2 SOUTH, DRIVE 12KM, TURN LEFT INTO MKUZE TAXI RANK AND RETURN ON THE SAME ROUTE.					
SKHEMELLE PASS MAKWAKWA, BHAMBANANA AND PROCEED STRAIGHT INGWAVUMA ROPAD, PASS NTABEYENGWE TO INGWAVUMA TAX AND RETURN TO THE SAME ROUTE.           12.4         22079A22079A00052195 - KWANGWANASE TO SKHEMELELE           FROM KWANGWANASE TAXI RANK WE TAKE R22/5 WEST ROAD, PASS ZANGOMENI, PASS NONDWAYIZA, PASS PHELINDABA CYCLE, PROCE STRAIGHT TO R522/5, PASS SCABAZINI, PASS MTIKINI AND SKHEMELELE AND RETURN TO THE SAME ROUTE           12.5         22079A22079A00052196 - KWANGWANASE TO EPHONDWENI           FROM KWANGWANASE TAXI RANK WE TAKE R22/5 WEST ROAD, PASS PHELINDABA CYCLE, PROCEED STRAIGHT TO R522/5, PASS SCABAZII           5HANGWANA, MTIKINI, SKHEMELELE, TURN TO D1894, PASS NDABA CLINIC, OPHONDWENI MARKET, DIRECT AND RETURN USING THE SAME           12.6         22079A22079A00052197 - KWANGWANASE TO MBAZWANA           FROM KWANGWANASE TAXI RANK WE TAKE R22/5 WEST ROAD, VIA PHELINDABA CYCLE, RETURN LEFT TO R22/0, PASS NSALAMANGA HIGH VIA GENERAL OR EGAGASINI, NGUTSHANA PASS MLAMULA, MSELENI HOSPITAL, MBAZWANA TAXI RANK, DIRECT AND RETURN ON THE SAME           12.7         22079A22079A00052199 - KWANGWANASE TO MANZENGWENYA           FROM KWANGWANASE TAXI RANK WE TAKE R22/5 WEST ROAD, PASS ZANGOMENI, KWA-NONDWAYIZA, PASS PHELINDABA CYCLE, TURN LE R22/0, PASS KOFI PRIMARY, VILANCE NSALAMANGA HIGH SCHOOL, PASS EGAGASINI, NGUTSHANA, LEFT TO 1949 STRAIGHT TO 1949, PA MAKATSINI, MAPHOVISENI, EMTHUZINI, PASS HLAHLLAMBA STRAIGHT TO CHITHIMUZI AND MANZENGWENYA PRIMARY SCHOOL AND DIRECT RETURN USING THE SAME ROUTE           12.8         22079A22079A00052199 - KWANGWANASE TO EMFIHLWENI           FROM KWANGWANASE TAXI RANK WE TAKE R22/5 WEST ROAD, TURN RIGHT TO THE SAMI ROU	12.3	22079A22079A00	0052194 - KWANGWANASE TO INGWAVUMA				
<ul> <li>FROM KWANGWANASE TAXI RANK WE TAKE R22/5 WEST ROAD, PASS ZANGOMENI, PASS NONDWAYIZA, PASS PHELINDABA CYCLE, PROCE STRAIGHT TO R522/5, PASS SCABAZINI, PASS MTIKINI AND SKHEMELELE AND RETURN TO THE SAME ROUTE</li> <li>22079A22079A00052196 - KWANGWANASE TO EPHONDWENI</li> <li>FROM KWANGWANASE TAXI RANK WE TAKE R22/5 WEST ROAD, PASS PHELINDABA CYCLE, PROCEED STRAIGHT TO R522/5, PASS SCABAZIN SHANGWANA, MTIKINI, SKHEMELELE, TURN TO D1894, PASS NDABA CLINIC, OPHONDWENI MARKET, DIRECT AND RETURN USING THE SAME</li> <li>22079A22079A00052197 - KWANGWANASE TO MBAZWANA</li> <li>FROM KWANGWANASE TAXI RANK WE TAKE R22/5 WEST ROAD, VIA PHELINDABA CYCLE, RETURN LEFT TO R22/0, PASS NSALAMANGA HIGH VIA GENERAL OR EGAGASINI, NGUTSHAMA PASS MLAMULA, MSELENI HOSPITAL, MBAZWANA TAXI RANK, DIRECT AND RETURN ON THE SAM</li> <li>22079A22079A00052198 - KWANGWANASE TO MANZENGWENYA</li> <li>FROM KWANGWANASE TAXI RANK WE TAKE R22/5 WEST ROAD, PASS ZANGOMENI, KWA-NONDWAYIZA, PASS PHELINDABA CYCLE, TURN LE R22/0, PASS KOPI PRIMARY, VILANCE NSALAMANGA HIGH SCHOOL, PASS EGAGASINI, NGUTSHAMA, LEFT TO D1849 STRAIGHT TO D1849, PA MAKATSINI, MAPHOYISENI, EMTHUZINI, PASS HLAHLAMBA STRAIGHT TO CHITHIMUZI AND MANZENGWENYA PRIMARY SCHOOL AND DIRECT RETURN USING THE SAME ROUTE</li> <li>22079A22079A00052199 - KWANGWANASE TO EMFIHLWENI</li> <li>FROM KWANGWANASE TAXI RANK WE TAKE R22/5 WEST ROAD, TURN RIGHT INTO D1881, PASS SHAYIANA HIGH SCHOOL, PASS ZAMALEKA MASINGA HOME STRAIGHT ROAD TO MFIHLWENI ROYAL AND RETURN TO THE SAME ROUTE</li> <li>22079A22079A00052209 - KWANGWANASE TO KWAPHUZANINI FROM KWANGWANASE TAXI RANK WE TAKE R22/5 WEST ROAD, TURN RIGHT INTO D1881, PASS SHAYIANA HIGH SCHOOL, PASS ZAMALEKA MASINGA HOME STRAIGHT ROAD TO MFIHLWENI ROYAL AND RETURN TO THE SAME ROUTE</li> <li>22079A22079A00052209 - KWANGWANASE TO KWAPHUZA BORDER, PASS NAZARETH CHURCH TEMPLE AND MTHWETHWA OLD SH STRAIGHT KWAPHUZA MINI BORDER POST DIRECT AND RETURN ON THE SAME ROUTE</li> <li>22079A22079A00052209 - KWANGWA</li></ul>		SKHEMELELE P	ASS MAKWAKWA, BHAMBANANA AND PROCEED				
<ul> <li>STRAIGHT TO R522/5, PASS SCABAZINI, PASS MTIKINI AND SKHEMELELE AND RETURN TO THE SAME ROUTE</li> <li>22079A22079A00052196 - KWANGWANASE TO EPHONDWENI</li> <li>FROM KWANGWANASE TAXI RANK WE TAKE R22/5 WEST ROAD, PASS PHELINDABA CYCLE, PROCEED STRAIGHT TO R522/5, PASS SCABAZII</li> <li>SHANGWANA, MTIKINI, SKHEMELELE, TURN TO D1894, PASS NDABA CLINIC, OPHONDWENI MARKET, DIRECT AND RETURN USING THE SAME</li> <li>22079A22079A00052197 - KWANGWANASE TO MBAZWANA</li> <li>FROM KWANGWANASE TAXI RANK WE TAKE R22/5 WEST ROAD, VIA PHELINDABA CYCLE, RETURN LEFT TO R22/0, PASS NSALAMANGA HIGH VIA GENERAL OR EGAGASINI, NGUTSHANA PASS MLAMULA, MSELENI HOSPITAL, MBAZWANA TAXI RANK, DIRECT AND RETURN ON THE SAME</li> <li>22079A22079A00052198 - KWANGWANASE TO MANZENGWENYA</li> <li>FROM KWANGWANASE TAXI RANK WE TAKE R22/5 WEST ROAD, PASS ZANGOMENI, KWA-NONDWAYIZA, PASS PHELINDABA CYCLE, TURN LE R22/0, PASS KOFI PRIMARY, VILANCE NSALAMANGA HIGH SCHOOL, PASS EGAGASINI, NGUTSHANA, LEFT TO D1849 STRAIGHT TO D1849, PA MAKATSINI, MAPHOYISENI, EMTHUZINI, PASS HLAHLAMBA STRAIGHT TO CHITHIMUZI AND MANZENGWENYA PRIMARY SCHOOL AND DIRECT RETURN USING THE SAME ROUTE</li> <li>22079A22079A00052199 - KWANGWANASE TO EMFIHLWENI</li> <li>FROM KWANGWANASE TAXI RANK WE TAKE R22/5 WEST ROAD, TURN RIGHT INTO D1881, PASS SHAYIANA HIGH SCHOOL, PASS ZAMALEKA MASINGA HOME STRAIGHT ROAD TO MFIHLWENI ROYAL AND TENTR TO THE SAME ROUTE</li> <li>22079A22079A00052199 - KWANGWANASE TO EMFIHLWENI</li> <li>FROM KWANGWANASE TAXI RANK WE TAKE R22/5 WEST ROAD, TURN RIGHT INTO D1881, PASS SHAYIANA HIGH SCHOOL, PASS ZAMALEKA MASINGA HOME STRAIGHT ROAD TO MFIHLWENI ROYAL AND RETURN TO THE SAME ROUTE</li> <li>22079A22079A00052109 - KWANGWANASE TO KWAPHUZAMINI</li> <li>FROM KWANGWANASE TAXI RANK WE TAKE R22/5 WEST ROAD, TURN RIGHT INTO D1881, PASS STAR OF THE SEA HIGH SCHOOL NEAR BORDER F SOKA LEZANGOMA, TURN LEFT ROAD NO NUMBER TO WAPHUZA BORDER, PASS NAZARETH CHURCH TEMPLE AND MTHWETHWA OLD SH STRAIGHT KWAP</li></ul>	12.4	22079A22079A00	0052195 - KWANGWANASE TO SKHEMELELE				
<ul> <li>FROM KWANGWANASE TAXI RANK WE TAKE R22/5 WEST ROAD, PASS PHELINDABA CYCLE, PROCEED STRAIGHT TO R522/5, PASS SCABAZII SHANGWANA, MTIKINI, SKHEMELELE, TURN TO D1894, PASS NDABA CLINIC, OPHONDWENI MARKET, DIRECT AND RETURN USING THE SAME</li> <li>22079A22079A00052197 - KWANGWANASE TO MBAZWANA</li> <li>FROM KWANGWANASE TAXI RANK WE TAKE R22/5 WEST ROAD, VIA PHELINDABA CYCLE, RETURN LEFT TO R22/0, PASS NSALAMANGA HIGH VIA GENERAL OR EGAGASINI, NGUTSHANA PASS MLAMULA, MSELENI HOSPITAL, MBAZWANA TAXI RANK, DIRECT AND RETURN ON THE SAME</li> <li>22079A22079A00052198 - KWANGWANASE TO MANZENGWENYA</li> <li>FROM KWANGWANASE TAXI RANK WE TAKE R22/5 WEST ROAD, PASS ZANGOMENI, KWA-NONDWAYIZA, PASS PHELINDABA CYCLE, TURN LE R22/0, PASS KOFI PRIMARY, VILANCE NSALAMANGA HIGH SCHOOL, PASS EGAGASINI, NGUTSHANA, LEFT TO D1849 STRAIGHT TO D1849, PA MAKATSINI, MAPHOYISENI, EMTHUZINI, PASS HLAHLAMBA STRAIGHT TO CHITHIMUZI AND MANZENGWENYA PRIMARY SCHOOL AND DIRECT RETURN USING THE SAME ROUTE</li> <li>22079A22079A00052199 - KWANGWANASE TO EMFIHLWENI</li> <li>FROM KWANGWANASE TAXI RANK WE TAKE R22/5 WEST ROAD, TURN RIGHT INTO D1881, PASS SHAYIANA HIGH SCHOOL, PASS ZAMALEKA MASINGA HOME STRAIGHT ROAD TO MFIHLWENI ROYAL AND RETURN TO THE SAME ROUTE</li> <li>22079A22079A00052199 - KWANGWANASE TO KWAPHUZA AND RETURN TO THE SAME ROUTE</li> <li>22079A20079A00052200 - KWANGWANASE TO KWAPHUZAMINI</li> <li>FROM KWANGWANASE TAXI RANK WE TAKE R22/5 EASTERN / NORTH LALA LODGE, PASS STAR OF THE SEA HIGH SCHOOL NEAR BORDER F SOKA LEZANGOMA, TURN LEFT ROAD NO NUMBER TO KWAPHUZA BORDER, PASS NAZARETH CHURCH TEMPLE AND MTHWETHWA OLD SH STRAIGHT KWAPHUZA MINI BORDER POST DIRECT AND RETURN ON THE SAME ROUTE</li> <li>12.10 22079A1205GJ10052209 - KWANGWANASE TO JOHANNESBURG</li> <li>FROM KWANGWANASE WE TAKE R22/5 WEST ROAD PASS PHELINDABA CYCLE, PROCEED STRAIGHT TO R522/5 PASS SKHEMELELE TO MAK BOOM GATE STRAIGHT TO BHAMBANANA TO JOZINI DAM, PROCEED STRAIGHT TO NKONKONI AND RIGHT TO N2, NORTH PASS PH</li></ul>							
<ul> <li>SHANGWANA, MTIKINI, SKHEMELELE, TURN TO D1894, PASS NDABA CLINIC, OPHONDWENI MARKET, DIRECT AND RETURN USING THE SAME</li> <li>22079A22079A00052197 - KWANGWANASE TO MBAZWANA</li> <li>FROM KWANGWANASE TAXI RANK WE TAKE R22/5 WEST ROAD, VIA PHELINDABA CYCLE, RETURN LEFT TO R22/0, PASS NSALAMANGA HIGH VIA GENERAL OR EGAGASINI, NGUTSHANA PASS MLAMULA, MSELENI HOSPITAL, MBAZWANA TAXI RANK, DIRECT AND RETURN ON THE SAM</li> <li>22079A22079A00052198 - KWANGWANASE TO MANZENGWENYA</li> <li>FROM KWANGWANASE TAXI RANK WE TAKE R22/5 WEST ROAD, PASS ZANGOMENI, KWA-NONDWAYIZA, PASS PHELINDABA CYCLE, TURN LE R22/0, PASS NGFI PRIMARY, VILANCE NSALAMANGA HIGH SCHOOL, PASS EGAGASINI, NGUTSHANA, LEFT TO D1849 STRAIGHT TO D1849, PA MAKATSINI, MAPHOYISENI, EMTHUZINI, PASS HLAHLAMBA STRAIGHT TO CHITHIMUZI AND MANZENGWENYA PRIMARY SCHOOL AND DIRECT RETURN USING THE SAME ROUTE</li> <li>22079A22079A00052199 - KWANGWANASE TO EMFIHLWENI</li> <li>FROM KWANGWANASE TAXI RANK WE TAKE R22/5 WEST ROAD, TURN RIGHT INTO D1881, PASS SHAYIANA HIGH SCHOOL, PASS ZAMALEKA MASINGA HOME STRAIGHT ROAD TO MFIHLWENI ROYAL AND RETURN TO THE SAME ROUTE</li> <li>22079A22079A00052200 - KWANGWANASE TO KWAPHUZAMINI</li> <li>FROM KWANGWANASE TAXI RANK WE TAKE R22/5 EASTERN / NORTH LALA LODGE, PASS STAR OF THE SEA HIGH SCHOOL NEAR BORDER F SOKA LEZANGOMA, TURN LEFT ROAD NO NUMBER TO KWAPHUZA BORDER, PASS NAZARETH CHURCH TEMPLE AND MTHWETHWA OLD SH STRAIGHT KWAPHUZA MINI BORDER POST DIRECT AND RETURN ON THE SAME ROUTE</li> <li>12.10 22079A1205GJ10052209 - KWANGWANASE TO JOHANNESBURG</li> <li>FROM KWANGWANASE WE TAKE R22/5 WEST ROAD PASS PHELINDABA CYCLE, PROCEED STRAIGHT TO R522/5 PASS SKHEMELELE TO MAK BOOM GATE STRAIGHT TO BHAMBANANA TO JOZINI DAM, PROCEED STRAIGHT TO NKONKONI AND RIGHT TO N2, NORTH PASS PHONGOLA TSHEJUBA HOSPITAL, PASS ERMILO WE PROCCEED TO R17 BETHAL PASS TRICHARD VIA KING ROSE LESLEY, PASS SPHINGS, PASS BENONG GATE STRAIGHT TO BHAMBANANA TO JOZINI DAM, PROCEED STRAIGHT TO NKONKONI AND RIGHT</li></ul>	12.5	22079A22079A00	0052196 - KWANGWANASE TO EPHONDWENI				
<ul> <li>FROM KWANGWANASE TAXI RANK WE TAKE R22/5 WEST ROAD, VIA PHELINDABA CYCLE, RETURN LEFT TO R22/0, PASS NSALAMANGA HIGH VIA GENERAL OR EGAGASINI, NGUTSHANA PASS MLAMULA, MSELENI HOSPITAL, MBAZWANA TAXI RANK, DIRECT AND RETURN ON THE SAM</li> <li>22079A22079A00052198 - KWANGWANASE TO MANZENGWENYA</li> <li>FROM KWANGWANASE TAXI RANK WE TAKE R22/5 WEST ROAD, PASS ZANGOMENI, KWA-NONDWAYIZA, PASS PHELINDABA CYCLE, TURN LE R22/0, PASS KOFI PRIMARY, VILANCE NSALAMANGA HIGH SCHOOL, PASS EGAGASINI, NGUTSHANA, LEFT TO D1849 STRAIGHT TO D1849, PA MAKATSINI, MAPHOYISENI, EMTHUZINI, PASS HLAHLAMBA STRAIGHT TO CHITHIMUZI AND MANZENGWENYA PRIMARY SCHOOL AND DIRECT RETURN USING THE SAME ROUTE</li> <li>22079A22079A00052199 - KWANGWANASE TO EMFIHLWENI</li> <li>FROM KWANGWANASE TAXI RANK WE TAKE R22/5 WEST ROAD, TURN RIGHT INTO D1881, PASS SHAYIANA HIGH SCHOOL, PASS ZAMALEKA MASINGA HOME STRAIGHT ROAD TO MFIHLWENI ROYAL AND RETURN TO THE SAME ROUTE</li> <li>22079A22079A00052200 - KWANGWANASE TO KWAPHUZAMINI</li> <li>FROM KWANGWANASE TAXI RANK WE TAKE R22/5 EASTERN / NORTH LALA LODGE, PASS STAR OF THE SEA HIGH SCHOOL NEAR BORDER F SOKA LEZANGOMA, TURN LEFT ROAD NO NUMBER TO KWAPHUZA BORDER, PASS STAR OF THE SEA HIGH SCHOOL NEAR BORDER F SOKA LEZANGOMA, TURN LEFT ROAD NO NUMBER TO KWAPHUZA BORDER, PASS NAZARETH CHURCH TEMPLE AND MTHWETHWA OLD SH STRAIGHT KWAPHUZA MINI BORDER POST DIRECT AND RETURN ON THE SAME ROUTE</li> <li>22079A1205GJ10052209 - KWANGWANASE TO JOHANNESBURG</li> <li>FROM KWANGWANASE WE TAKE R22/5 WEST ROAD PASS PHELINDABA CYCLE, PROCEED STRAIGHT TO R522/5 PASS SKHEMELELE TO MAK BOOM GATE STRAIGHT TO BHAMBANANA TO JOZINI DAM, PROCEED STRAIGHT TO NKONKONI AND RIGHT TO N2, NORTH PASS PHONGOLA TSHEJUBA HOSPITAL, PASS ERMELO WE PROCEED TO R17 BETHAL PASS TRICHARD VIA KING ROSE LESLEY, PASS SPRINGS, PASS BENONG GATE STRAIGHT NO WE TAKE COMMERCIAL STRAET STRAIGHT, TURN TO WALMARUS STREET, TURN TO WANDERES SREET TO THE PARK CITY T</li> </ul>							
<ul> <li>VIA GENERAL OR EGAGASINI, NGUTSHANA PASS MLAMULA, MSELENI HOSPITAL, MBAZWANA TAXI RANK, DIRECT AND RETURN ON THE SAM</li> <li>12.7 22079A22079A00052198 - KWANGWANASE TO MANZENGWENYA</li> <li>FROM KWANGWANASE TAXI RANK WE TAKE R22/5 WEST ROAD, PASS ZANGOMENI, KWA-NONDWAYIZA, PASS PHELINDABA CYCLE, TURN LE R22/0, PASS KOFI PRIMARY, VILANCE NSALAMANGA HIGH SCHOOL, PASS EGAGASINI, NGUTSHANA, LEFT TO D1849 STRAIGHT TO D1849, PA MAKATSINI, MAPHOYISENI, EMTHUZINI, PASS HLAHLAMBA STRAIGHT TO CHITHIMUZI AND MANZENGWENYA PRIMARY SCHOOL AND DIRECT RETURN USING THE SAME ROUTE</li> <li>12.8 22079A22079A00052199 - KWANGWANASE TO EMFIHLWENI</li> <li>FROM KWANGWANASE TAXI RANK WE TAKE R22/5 WEST ROAD, TURN RIGHT INTO D1881, PASS SHAYIANA HIGH SCHOOL, PASS ZAMALEKA MASINGA HOME STRAIGHT ROAD TO MFIHLWENI ROYAL AND RETURN TO THE SAME ROUTE</li> <li>12.9 22079A22079A00052200 - KWANGWANASE TO KWAPHUZAMINI</li> <li>FROM KWANGWANASE TAXI RANK WE TAKE R22/5 EASTERN / NORTH LALA LODGE, PASS STAR OF THE SEA HIGH SCHOOL NEAR BORDER F SOKA LEZANGOMA, TURN LEFT ROAD NO NUMBER TO KWAPHUZA BORDER, PASS NAZARETH CHURCH TEMPLE AND MTHWETHWA OLD SH STRAIGHT KWAPHUZA MINI BORDER POST DIRECT AND RETURN ON THE SAME ROUTE</li> <li>12.10 22079A1205GJ10052209 - KWANGWANASE TO JOHANNESBURG</li> <li>FROM KWANGWANASE WE TAKE R22/5 WEST ROAD PASS PHELINDABA CYCLE, PROCEED STRAIGHT TO R522/5 PASS SKHEMELELE TO MAK BOOM GATE STRAIGHT TO BHAMBANANA TO JOZINI DAM, PROCEED STRAIGHT TO NKONKONI AND RIGHT TO N2, NORTH PASS PHONGOLA TSHEJUBA HOSPITAL, PASS ERMELO WE PROCEED TO R17 BETHAL PASS TRICHARD VIA KING ROSE LESLEY, PASS SPRINGS, PASS BENON GERMISTON WE TAKE COMMERCIAL STREET STRAIGHT, TURN TO WALMARUS STREET, TURN TO WANDARES STREET TO THE PARK CITY T</li> </ul>	12.6	22079A22079A00	0052197 - KWANGWANASE TO MBAZWANA				
<ul> <li>FROM KWANGWANASE TAXI RANK WE TAKE R22/5 WEST ROAD, PASS ZANGOMENI, KWA-NONDWAYIZA, PASS PHELINDABA CYCLE, TURN LE R22/0, PASS KOFI PRIMARY, VILANCE NSALAMANGA HIGH SCHOOL, PASS EGAGASINI, NGUTSHANA, LEFT TO D1849 STRAIGHT TO D1849, PA MAKATSINI, MAPHOYISENI, EMTHUZINI, PASS HLAHLAMBA STRAIGHT TO CHITHIMUZI AND MANZENGWENYA PRIMARY SCHOOL AND DIRECT RETURN USING THE SAME ROUTE</li> <li>22079A22079A00052199 - KWANGWANASE TO EMFIHLWENI</li> <li>FROM KWANGWANASE TAXI RANK WE TAKE R22/5 WEST ROAD, TURN RIGHT INTO D1881, PASS SHAYIANA HIGH SCHOOL, PASS ZAMALEKA MASINGA HOME STRAIGHT ROAD TO MFIHLWENI ROYAL AND RETURN TO THE SAME ROUTE</li> <li>22079A22079A00052100 - KWANGWANASE TO KWAPHUZAMINI</li> <li>FROM KWANGWANASE TAXI RANK WE TAKE R22/5 EASTERN / NORTH LALA LODGE, PASS STAR OF THE SEA HIGH SCHOOL NEAR BORDER F SOKA LEZANGOMA, TURN LEFT ROAD NO NUMBER TO KWAPHUZA BORDER, PASS NAZARETH CHURCH TEMPLE AND MTHWETHWA OLD SH STRAIGHT KWAPHUZA MINI BORDER POST DIRECT AND RETURN ON THE SAME ROUTE</li> <li>22079A1205GJ10052209 - KWANGWANASE TO JOHANNESBURG</li> <li>FROM KWANGWANASE WE TAKE R22/5 WEST ROAD PASS PHELINDABA CYCLE, PROCEED STRAIGHT TO R522/5 PASS SKHEMELELE TO MAK BOOM GATE STRAIGHT TO BHAMBANANA TO JOZINI DAM, PROCEED STRAIGHT TO NKONKONI AND RIGHT TO N2, NORTH PASS PHONGOLA TSHEJUBA HOSPITAL, PASS ERMELO WE PROCEED TO R17 BETHAL PASS TRICHARD VIA KING ROSE LESLEY, PASS SPRINGS, PASS BENONG GERMISTON WE TAKE COMMERCIAL STREET STRAIGHT, TURN TO WALMARUS STREET, TURN TO WADRERS STREET TO THE PARK CITY TO MALMARUS STREET, TURN TO WADRESS STREET TO THE PARK CITY TO MALMARUS STREET, TURN TO WADRESS STREET TO THE PARK CITY TO MALMARUS STREET, TURN TO WADRESS STREET TO THE PARK CITY TO MALMARUS STREET, TURN TO WADRERS STREET TO THE PARK CITY TO MALMARUS STREET, TURN TO WADRERS STREET TO THE PARK CITY TO MALMARUS STREET, TURN TO WADRERS STREET TO THE PARK CITY TO MALMARUS STREET, TURN TO WADRERS STREET TO THE PARK CITY TO MALMARUS STREET.</li> </ul>		VIA GENERAL O	R EGAGASINI, NGUTSHANA PASS MLAMULA, MS	ELENI HOSPITAL, M			
<ul> <li>R22/0, PASS KOFI PRIMARY, VILANCE NSALAMANGA HIGH SCHOOL, PASS EGAGASINI, NGUTSHANA, LEFT TO D1849 STRAIGHT TO D1849, PA MAKATSINI, MAPHOYISENI, EMTHUZINI, PASS HLAHLAMBA STRAIGHT TO CHITHIMUZI AND MANZENGWENYA PRIMARY SCHOOL AND DIRECT RETURN USING THE SAME ROUTE</li> <li>22079A22079A00052199 - KWANGWANASE TO EMFIHLWENI FROM KWANGWANASE TAXI RANK WE TAKE R22/5 WEST ROAD, TURN RIGHT INTO D1881, PASS SHAYIANA HIGH SCHOOL, PASS ZAMALEKA MASINGA HOME STRAIGHT ROAD TO MFIHLWENI ROYAL AND RETURN TO THE SAME ROUTE</li> <li>22079A22079A00052200 - KWANGWANASE TO KWAPHUZAMINI FROM KWANGWANASE TAXI RANK WE TAKE R22/5 EASTERN / NORTH LALA LODGE, PASS STAR OF THE SEA HIGH SCHOOL NEAR BORDER F SOKA LEZANGOMA, TURN LEFT ROAD NO NUMBER TO KWAPHUZAMINI FROM KWANGWANASE TAXI RANK WE TAKE R22/5 EASTERN / NORTH LALA LODGE, PASS NAZARETH CHURCH TEMPLE AND MTHWETHWA OLD SH STRAIGHT KWAPHUZA MINI BORDER POST DIRECT AND RETURN ON THE SAME ROUTE</li> <li>22079A1205GJ10052209 - KWANGWANASE TO JOHANNESBURG FROM KWANGWANASE WE TAKE R22/5 WEST ROAD PASS PHELINDABA CYCLE, PROCEED STRAIGHT TO R522/5 PASS SKHEMELELE TO MAK BOOM GATE STRAIGHT TO BHAMBANANA TO JOZINI DAM, PROCEED STRAIGHT TO NKONKONI AND RIGHT TO N2, NORTH PASS PHONGOLA TSHEJUBA HOSPITAL, PASS ERMELO WE PROCEED TO R17 BETHAL PASS TRICHARD VIA KING ROSE LESLEY, PASS SPRINGS, PASS BENON GERMISTON WE TAKE COMMERCIAL STREET STRAIGHT, TURN TO WALMARUS STREET, TURN TO WANDARES STREET TO THE PARK CITY T</li> </ul>	12.7	22079A22079A00	0052198 - KWANGWANASE TO MANZENGWENYA				
<ul> <li>FROM KWANGWANASE TAXI RANK WE TAKE R22/5 WEST ROAD, TURN RIGHT INTO D1881, PASS SHAYIANA HIGH SCHOOL, PASS ZAMALEKA MASINGA HOME STRAIGHT ROAD TO MFIHLWENI ROYAL AND RETURN TO THE SAME ROUTE</li> <li>22079A22079A00052200 - KWANGWANASE TO KWAPHUZAMINI</li> <li>FROM KWANGWANASE TAXI RANK WE TAKE R22/5 EASTERN / NORTH LALA LODGE, PASS STAR OF THE SEA HIGH SCHOOL NEAR BORDER F SOKA LEZANGOMA, TURN LEFT ROAD NO NUMBER TO KWAPHUZA BORDER, PASS NAZARETH CHURCH TEMPLE AND MTHWETHWA OLD SH STRAIGHT KWAPHUZA MINI BORDER POST DIRECT AND RETURN ON THE SAME ROUTE</li> <li>22079A1205GJ10052209 - KWANGWANASE TO JOHANNESBURG</li> <li>FROM KWANGWANASE WE TAKE R22/5 WEST ROAD PASS PHELINDABA CYCLE, PROCEED STRAIGHT TO R522/5 PASS SKHEMELELE TO MAK BOOM GATE STRAIGHT TO BHAMBANANA TO JOZINI DAM, PROCEED STRAIGHT TO NKONKONI AND RIGHT TO N2, NORTH PASS PHONGOLA TSHEJUBA HOSPITAL, PASS ERMELO WE PROCEED O R17 BETHAL PASS TRICHARD VIA KING ROSE LESLEY, PASS SRINGS, PASS BENON GERMISTON WE TAKE COMMERCIAL STREET STRAIGHT, TURN TO WALMARUS STREET, TURN TO WANDERES STREET TO THE PARK CITY TO MALMARUS STREET, TURN TO WANDERES STREET TO THE PARK CITY TO MALMARUS STREET, TURN TO WANDERES STREET TO THE PARK CITY TO MALMARUS STREET, TURN TO WANDERES STREET TO THE PARK CITY TO MALMARUS STREET, TURN TO WANDERES STREET TO THE PARK CITY TO MALMARUS STREET, TURN TO WANDERES STREET TO THE PARK CITY TO MALMARUS STREET, TURN TO WANDERES STREET TO THE PARK CITY TO MALMARUS STREET, TURN TO WANDERES STREET TO THE PARK CITY TO MALMARUS STREET, TURN TO WANDERES STREET TO THE PARK CITY TO MALMARUS STREET, TURN TO WANDERES STREET TO THE PARK CITY TO MALMARUS STREET, TURN TO WANDERES STREET TO THE PARK CITY TO MALMARUS STREET, TURN TO WANDERES STREET TO THE PARK CITY TO MALMARUS STREET, TURN TO WANDERES STREET TO THE PARK CITY TO MALMARUS STREET, TURN TO WANDERES STREET TO THE PARK CITY TO MALMARUS STREET, TURN TO WANDERES STREET TO THE PARK CITY TO MALMARUS STREET, TURN TO WANDERES STREET TO THE PARK CITY TO MALMARUS STREET, T</li></ul>		R22/0, PASS KO MAKATSINI, MAR	FI PRIMARY, VILANCE NSALAMANGA HIGH SCHÓ PHOYISENI, EMTHUZINI, PASS HLAHLAMBA STRA	OOL, PASS EGAGASI	NI, NGUTSHANA, LEFT TO D1849 STRAIGHT TO D1849, PASS		
<ul> <li>MASINGA HOME STRAIGHT ROAD TO MFIHLWENI ROYAL AND RETURN TO THE SAME ROUTE</li> <li>22079A22079A00052200 - KWANGWANASE TO KWAPHUZAMINI</li> <li>FROM KWANGWANASE TAXI RANK WE TAKE R22/5 EASTERN / NORTH LALA LODGE, PASS STAR OF THE SEA HIGH SCHOOL NEAR BORDER F SOKA LEZANGOMA, TURN LEFT ROAD NO NUMBER TO KWAPHUZA BORDER, PASS NAZARETH CHURCH TEMPLE AND MTHWETHWA OLD SH STRAIGHT KWAPHUZA MINI BORDER POST DIRECT AND RETURN ON THE SAME ROUTE</li> <li>22079A1205GJ10052209 - KWANGWANASE TO JOHANNESBURG</li> <li>FROM KWANGWANASE WE TAKE R22/5 WEST ROAD PASS PHELINDABA CYCLE, PROCEED STRAIGHT TO R522/5 PASS SKHEMELELE TO MAK BOOM GATE STRAIGHT TO BHAMBANANA TO JOZINI DAM, PROCEED STRAIGHT TO NKONKONI AND RIGHT TO N2, NORTH PASS PHONGOLA TSHEJUBA HOSPITAL, PASS ERMELO WE PROCEED TO R17 BETHAL PASS TRICHARD VIA KING ROSE LESLEY, PASS SRINGS, PASS BENOM GERMISTON WE TAKE COMMERCIAL STREET STRAIGHT, TURN TO WALMARUS STREET, TURN TO WANDERES STREET TO THE PARK CITY T</li> </ul>	12.8	22079A22079A00	0052199 - KWANGWANASE TO EMFIHLWENI				
<ul> <li>FROM KWANGWANASE TAXI RANK WE TAKE R22/5 EASTERN / NORTH LALA LODGE, PASS STAR OF THE SEA HIGH SCHOOL NEAR BORDER F SOKA LEZANGOMA, TURN LEFT ROAD NO NUMBER TO KWAPHUZA BORDER, PASS NAZARETH CHURCH TEMPLE AND MTHWETHWA OLD SH STRAIGHT KWAPHUZA MINI BORDER POST DIRECT AND RETURN ON THE SAME ROUTE</li> <li>22079A1205GJ10052209 - KWANGWANASE TO JOHANNESBURG</li> <li>FROM KWANGWANASE WE TAKE R22/5 WEST ROAD PASS PHELINDABA CYCLE, PROCEED STRAIGHT TO R522/5 PASS SKHEMELELE TO MAK BOOM GATE STRAIGHT TO BHAMBANANA TO JOZINI DAM, PROCEED STRAIGHT TO NKONKONI AND RIGHT TO N2, NORTH PASS PHONGOLA TSHEJUBA HOSPITAL, PASS ERMELO WE PROCEED O R17 BETHAL PASS TRICHARD VIA KING ROSE LESLEY, PASS SPRINGS, PASS BENON GERMISTON WE TAKE COMMERCIAL STREET STRAIGHT, TURN TO WALMARUS STREET, TURN TO WANDERES STREET TO THE PARK CITY T</li> </ul>							
SOKA LEZANGOMA, TURN LEFT ROAD NO NUMBER TO KWAPHUZA BORDER, PASS NAZARETH CHURCH TEMPLE AND MTHWETHWA OLD SHISTRAIGHT KWAPHUZA MINI BORDER POST DIRECT AND RETURN ON THE SAME ROUTE         12.10       22079A1205GJ10052209 - KWANGWANASE TO JOHANNESBURG         FROM KWANGWANASE WE TAKE R22/5 WEST ROAD PASS PHELINDABA CYCLE, PROCEED STRAIGHT TO R522/5 PASS SKHEMELELE TO MAK         BOOM GATE STRAIGHT TO BHAMBANANA TO JOZINI DAM, PROCEED STRAIGHT TO NKONKONI AND RIGHT TO N2, NORTH PASS PHONGOLA         TSHEJUBA HOSPITAL, PASS ERMELO WE PROCEED TO R17 BETHAL PASS TRICHARD VIA KING ROSE LESLEY, PASS SRIES, PASS BENON         GERMISTON WE TAKE COMMERCIAL STREET STRAIGHT, TURN TO WALMARUS STREET, TURN TO WANDERES STREET TO THE PARK CITY T	12.9	22079A22079A00	0052200 - KWANGWANASE TO KWAPHUZAMINI				
FROM KWANGWANASE WE TAKE R22/5 WEST ROAD PASS PHELINDABA CYCLE, PROCEED STRAIGHT TO R522/5 PASS SKHEMELELE TO MAK BOOM GATE STRAIGHT TO BHAMBANANA TO JOZINI DAM, PROCEED STRAIGHT TO NKONKONI AND RIGHT TO N2, NORTH PASS PHONGOLA TSHEJUBA HOSPITAL, PASS ERMELO WE PROCEED TO R17 BETHAL PASS TRICHARD VIA KING ROSE LESLEY, PASS SPRINGS, PASS BENON GERMISTON WE TAKE COMMERCIAL STREET STRAIGHT, TURN TO WALMARUS STREET, TURN TO WANDERES STREET TO THE PARK CITY T		SOKA LEZANGO	MA, TURN LEFT ROAD NO NUMBER TO KWAPHU	JZA BORDER, PASS	NAZARETH CHURCH TEMPLE AND MTHWETHWA OLD SHOP,		
BOOM GATE STRAIGHT TO BHAMBANANA TO JOZINI DAM, PROCEED STRAIGHT TO NKONKONI AND RIGHT TO N2, NORTH PASS PHONGOLA TSHEJUBA HOSPITAL, PASS ERMELO WE PROCEED TO R17 BETHAL PASS TRICHARD VIA KING ROSE LESLEY, PASS SPRINGS, PASS BENON GERMISTON WE TAKE COMMERCIAL STREET STRAIGHT, TURN TO WALMARUS STREET, TURN TO WANDERES STREET TO THE PARK CITY T	12.10	22079A1205GJ10052209 - KWANGWANASE TO JOHANNESBURG					
NO.1 AND RETURN USING THE SAME ROUTE.		BOOM GATE ST TSHEJUBA HOS GERMISTON WE	RAIGHT TO BHAMBANANA TO JOZINI DAM, PROC PITAL, PASS ERMELO WE PROCEED TO R17 BET E TAKE COMMERCIAL STREET STRAIGHT, TURN	CEED STRAIGHT TO THAL PASS TRICHAR	NKONKONI AND RIGHT TO N2, NORTH PASS PHONGOLA PASS D VIA KING ROSE LESLEY, PASS SPRINGS, PASS BENONI VIA		

		transport Department:		GAZETTE		
Z		Transport Province of KwaZulu-Natal		LGKZNG39-2020-JAN REGION: ALL		
1)	Application Nur	nber: APP0120649	2)	Gazette Number: LGKZNG39-2020-JAN		
3)	Applicant: BA M ID NO. 3203225	ZELEMU	4)	Applicant Address: P.O BOX 26138 OSHABENI PORT SHEPSTINE 4240		
5)	Existing Licence ID NO. NOT APP	e Holder: NOT APPLICABLE PLICABLE	6)	Existing Licence Holder Address: NOT APPLICABLE		
7)	Type of applicat	ion: NEW OPERATING LICENCE	8)	Operating Licence Number: NOTAVAILABLE		
9)	Vehicle Type: M	INIBUS	10)	1 X 15 (SEATED) + 0 (STANDING)		
11)	Region: UGU-O	GWINI				
12.1	2100HE11008Z1	0054980 - 4. PORT SHEPSTONE TO JOHANNESBURG.				
	PORT SHEPSTO N3 WEST JOHAN RETURN.	NE TAXI RANK TO RYDER STREET JOINING R102 TO HIBBE NNESBURG, INTO AND ALONG HARROW ROAD, ANDERSON	RDENE	URN WINKELSPRUIT TO UMBUMBULU TO PIETERMARITZBURG TO TO WANDERERS STREET TAXI RANK JOHANNESBURG AND		
12.2	2100HE21004R1	0054976 - PORT SHEPSTONE TO DURBAN				
	ROAD TO OFF L			IBBERDENE, FAFA, UMKOMAAS, AMANZIMTOTI JOINING JOURNEY JRN TO PORT SHEPSTONE OFFLOAD, UMTHWALUME, HIBBERDENE		
12.3	2100HE3202US1	0054979 - PORT SHEPSTONE TO MTATA				
	PORT SHEPSTO UMTATA TO MAI SHEPSTONE TA	DERIA STREET, AND RETURN TO PORT SHEPSTONE. OFF L	NI- HARD Joad Pa	ING- KOKSTAD OFF LOAD MT AYLIFF, QUMBU, TSOLO, MT FREE TO DDOCK, MURCHISON, BOBOYI, MARBURG BATES DIRECT TO PORT		
12.4	22067A22066O1	0054977 - 2. PORT SHEPSTONE TO UMZINTO				
		INE TAXI RANK ALONG RYDER STREET JOINING R102 TO H INE TAXI RANK OFF LOAD FAFA, HIBBERDENE DIRECT TO F		N JOINING SEZELA ROAD TO UMZINTO TAXI RANK RETURN TO		
12.5	22067A22067A00	0054982 - FROM ZAMOKUHLE TAXI RANK TO POINT WITHIN		VINCE OF KZN ONLY. NO PICKING UP OR SETTING DOWN OF		
12.6	PASSENGERS E		RYDER	STREET TUM RIGHT INTO NELSON MANDELA DRIVE PROCEED		
	TURN RIGHT IN HOSPITAL, DRO FROM APPROVE OFF AT IZINGOL STREET AND IN	TO N2 AND PROCEED ALONG NO PICKING UP PASSENGER: P OFF AT RIETFLEGH PROCEED TO APPROVED TAXI RANK ED TAXI RANK UMZIMKHULU TUM INTO R56 PROCEED ALO WENI, MURCHISON, BHOBHOYI, MARBURG, PROCEED AND TO APPROVED TAXI RANK PORT SHEPSTONE NO PICKING	s, turn UMZIMK NG R56 T D TUM LE UP OF P	RIGHT INTO R56 PROCEED AND DROP OFF AT MBIZWENI HULU AND LOAD OFF. URN. LEFT INTO N2 PROCEED PASS HARDING PROCEED DROP FT INTO NELSON MANDELA DRIVE TURN LEFT INTO RYDER ASSENGERS ON THE ROUTE TO PORT SHEPSTONE.		
12.7	LEFT INTO CON RIGHT INTO R39 DROP OFF PASS	NER STREET AND RIGHT INTO BAZLEY STREET TURN RIGH DROP OFF AND PICK UP AT SOUTH COAST MALL AT SHEL SENGERS AT SHELLY BEACH, UVONGO, MANABA, NKONGV I RANK IN MARGATE AND OFF LOAD.	IT INTO I	DER STREET TURN RIGHT INTO DENIS SHEPSTONE STREET TURN 12 PROCEED AND TURN LEFT INTO R620, PROCEED AND TURN 14 RETURN ALONG R39 AND TURN RIGHT INTO R620 PROCEED DCEED STRAIGHT ALONG R620 PROCEED AND TURN LEFT INTO		
	FROM APPROVED TAXI RANK MARGATE TURN RIGHT INTO R620 PROCEED ALONG AND DROP OFF AT MANABA, UVONGO, SHELLY BEACH AND TURN LEFT INTO R39 DROP OFF AND PICK UP AT SOUTH COAST MALL, RETURN ALONG R39 AND LEFT INTO R620 PROCEED AND DROP OFF AND PICK UP AT VILLA MOYA PROCEED AND DROP OFF AT SAVIDI FET COLLEGE PROCEED AND DROP OFF PROCEED TURN RIGHT INTO N2 TURN LEFT INTO BAZLEY STREET, DROP OFF AT PORT SHEPSTONE DISTRICT HOSPITAL PROCEED AND DROP OFF AT PORT SHEPSTONE LIBRARY, TURN RIGHT INTO CONNOR STREET AND LEFT INTO WOOLY STREET LEFT INTO DENIS SHEPSTONE STREET AND TURN INTO RYDER STREET PROCEED INTO APPROVED TAXI RANK IN PORT SHEPSTONE.					
12.8	KZPRERC2710251 - FROM APPROVED RANK IN PORT SHEPSTONE PROCEED ALONG RYDER STREET TURN LEFT INTO DENIS SHEPSTONE STREET PROCEED AND TURN RIGHT INTO WOOLY STREET AND TURN LEFT INTO CONOR STREET AND TURN RIGHT INTO AIKEN STREET, PROCEED TURN LEFT INTO R102 PROCEED TURN RIGHT INTO N2 NORTH PROCEED AND TUM LEFT ISEZELA ROAD PROCEED ALONG OFF LOAD EMALANGENI PROCEED STRAIGHT TURN RIGHT INTO APPROVED TAXI RANT AT UMZINTO.					
	INBOUND ROUT	E:				
	FROM APPROVED TAXI RANK IN UMZINTO TURN LEFT INTO UMZINTO MAIN ROAD PROCEED ALONG INTO SEZELA ROAD TURN RIGHT INTO N2 SOUTH PROCEED AND DROP OFF EFAFA, MTHWALUME, HIBBERDENE PROCEED ALONG R102 TURN RIGHT INTO AIKEN STREET AND TURN LEFT INTO CONOR STREET AND TURN RIGHT INTO WOOLY STREET, AND LEFT INTO DENIS SHEPSTONE STREET AND TURN RIGHT INTO RYDER STREET STRAIGHT INTO APPROVED TAXI RANK IN PORT SHEPSTONE AND OFF LOAD.					
12.9	TURN RIGHT IN	KZPRERC2710349 - FROM APPROVED TAXI RANK PORT SHEPSTONE INTO RYDER STREET TURN RIGHT INTO NELSON MANDELA DRIVE PROCEED, TURN RIGHT INTO N2 NO PICK UP ON N2 PROCEED AND TURN RIGHT INTO HLOPHE STREET (R56) PROCEED TUM RIGHT INTO APPROVED TAXI RANK KOKSTAD AND OFF LOAD.				
	INBOUND ROUT	E:				
	MURCHISON, BH			K UP ON THE ROAD TURN LEFT INTO N2, PROCEED DROP OFF AT RN LEFT INTO RYDER STREET AND INTO APPROVED TAXI RANK		

		<b>transport</b> Department: Transport Province of KwaZulu-Natal		GAZETTE LGKZNG39-2020-JAN REGION: ALL		
1)	Application Nur	nber: APP0120655	2)	Gazette Number: LGKZNG39-2020-JAN		
3)	Applicant: TM N ID NO. 5407250 Association: MR		4)	Applicant Address: 08 HULLET ROAD ELANGENI VILLAGE HAMMARSDALE 3700		
5)	Existing Licenc ID NO. 4804045	e Holder: SS MAKHAYE 740082	6)	Existing Licence Holder Address: 8 HULLETS ROAD ELANGENI HAMMERSDALE		
				3700		
7)		tion: DECEASED TRANSFER	8)	Operating Licence Number: LGKZN1503000911		
9)	Vehicle Type: N		10)	1 X 15 (SEATED) + 0 (STANDING)		
11)	Region: DURBA					
12.1	22065P22065Q0	0052034 - MPUMALANGA TAXI RANK TO CATO RIDGE AND	ABBATOI	R.		
	3, TURN LEFT P	423 / EDDY HAGAN, DRIVE INTO CATO RIDGE ABBATTOIR		FURN RIGHT 74095 STREET, TURN LEFT P385 BECOMING R103/P1- ( AND RETURN BACK ON THE SAME ROUTE.		
12.2	22065P22065F10	0052033 - MPUMALANGA – CAMPERDOWN.				
	ROUTE: P385, N			AXI RANK – ADJACENT TO CAMPERDOWN STATION (KPC 0021).		
		OM CAMPERDOWN TAXI RANK – ADJACENT TO CAMPERD NK SQUARE, SHEPSTONE, BISHOP, P418, N3, P385 TO MPU				
12.3	22065P22065P0	0052035 - MPUMALANGA TAXI RANK TO UMLAAS ROAD.				
	P385, TURN LEF			TURN LEFT 2011 STREET, TURN RIGHT 74095 STREET, TURN LEFT		
	MEYIWA MAIN F			DGE OFF-RAMP – JOIN R103, TURN RIGHT GEORGEDALE ROAD, TOWNSHIP (ALL SECTIONS INCLUDING EMALANGENI).		
12.4		0052039 - MPUMALANGA TAXI RANK TO ESTCOURT.				
		M MPUMALANGA TAXI RANK, TURN RIGHT TO MEYIWA MAI ET, ALEXANDRA STREET TO ESTCOURT TAXI RANK.	N ROAD, (	GEORGEDALE ROAD, JOIN R103,N3, OFF RAMP ESTCOURT,		
		OM ESTCOURT TAXI RANK – ALEXANDRA STREET – HARD NK JOIN R103, TURN RIGHT GEORGEDALE ROAD – MEYIV		EET TO R103, JOIN N3 DURBAN, MPUMALANGA, INCHANGA, CATO ROAD TO MPUMALANGA TOWNSHIP (ALL SECTIONS AND		
12.5	22065P22019O1	0052040 - MPUMALANGA TAXI RANK TO MATATIELE.				
	PIETERMARITZE	M MPUMALANGA TAXI RANK, TURN RIGHT TO MEYIWA ROA BURG, AND TURN OFF TO R56 UMLAAS ROAD. OND, IXOPO, UMZIMKHULU, KOSTAD TO OFFLOAD MATATII		LEFT TO GEORGEDALE ROAD, JOIN R103, N3 TO KET STREET, STATION ROAD, INTO MATATIELE TAXI RANK.		
		OM MATATIELE TAXI RANK, STATION ROAD, MARKET ROA S ROAD, CAMPERDOWN, CATO RIDGE GEORGEDALE TO N				
12.6		0052047 - MPUMALANGA TO WESTMEAD.				
	FROM MPUMALANGA TAXI RANK ON MEYIWA MAIN ROAD, TURN LEFT 2011 STREET, TURN RIGHT 74095 STREET, TURN RIGHT P385, TURN RIGHT N3, PASS MARIANHILL TOLL PLAZA, LEFT RICHMOND ROAD, LEFT WESTMEAD ROAD, LEFT ALEXANDER ROAD, RIGHT TRAFFORD ROAD, LEFT RICHMOND ROAD, LEFT SWANFIELD ROAD, LEFT INTO TAXI HOLDING ON COMMERCIAL ROAD AND RETURN BACK ON THE SAME ROUTE TO ALL UNITS WITHIN MPUMALANGA					
12.7	22065K2206LS0	0052048 - MPUMALANGA TAXI RANK TO DURBAN.				
	FROM MPUMALANGA TAXI RANK ON MEYIWA MAIN ROAD, TURN LEFT 2011 STREET, TURN RIGHT 74095 STREET, TURN RIGHT P385, TURN RIGHT N3, PASS MARRIANHILL TOLL PLAZA, OR N3, LEFT M13, LEFT OLD MAIN ROAD PINETOWN, RIGHT STAPLETON ROAD, LEFT M13, LEFT N3, TURN LEFT INTO BEREA ROAD NORTH, RIGHT INTO BEREA ROAD, INTO WEST STREET, LEFT TURN RUSSELL STREET AND RANK AT THE INTERSECTION OF RUSSELL STREET AND PINE STREET.					
	ALTERNATIVE ROUTE.					
40.5	TURN SMITH ST PINE STREET, L	REET, RIGHT TURN RUSSELL STREET AND PROCEED TO I EFT TURN INTO N3, FROM THE N3 DRIVE BACKWARDS ON	RANK AS	IGHT INTO GREY STREET, BECOMING BROAD STREET, RIGHT ABOVE, RETURN TRIP – FROM RANK AT THE INTERSECTION OF E ROUTE AS THE FORWARD TRIP.		
12.8	22065K22065K0	0052050 - CHARTER SERVICE.				
	FROM MPUMALANGA TAXI RANK TO POINT WITHIN THE PROVINCE OF KZN ONLY.NO PICKING UP OR SETTING DOWN OF PASSENGERS EN ROUTE.					

		<b>transport</b> Department: Transport Province of KwaZulu-Natal	GAZETTE LGKZNG39-2020-JAN REGION: ALL
12.9	22065P22068T10	0052032 - MPUMALANGA - PIETERMARITZBURG (VIA CHURCH STREET).	
		/I MPUMALANGA, P385, N3, N3/P338 (UMLAAS ROAD) INTERCHANGE, N3, MARKET ROAD KWANA (EAST), BOOM STREET TO BOOM / RETIEF TAXI TERMINAL (KPC0013).	) INTERCHANGE, N3, BHAMBATHA (GREYTOWN),
		OM BOOM / TAXI TERMINAL (KPC0013), BOOM STREET, MASUKWANA STREET (EAST), E HANGE, N3, P385.	CHO ROAD, ORTHMANN, N3, N3/P338 (UMLAAS
	ALTERNATIVE -	INBOUND	
		18, CHURCH STREET, VR PLANK SQUARE (CAMPERDOWN TAXI RANK KPX0021, VR PLA ROAD) INTERCHANGE, N3, MARKET ROAD INTERCHANGE, N3, BHAMBATHA (GREYTOWI	
	(B) P385, N3, P41 P338 (UMLAAS F	18, CHURCH STREET, VR PLANK SQUARE (CAMPERDOWN TAXI RANK KPX 0021), VR PL ROAD), INTERCHANGE, N3, MARKET ROAD INTERCHANGE, N3, ARMITAGE, CHATTERTO STREET, PINE STREET, BOOM STREET.	
	ALTERNATIVE -	OUTBOUND,	
		ET, MASUKWANA (EAST), ECHO, ORTHMANN, N3, N3 / P338 (UMLAAS ROAD) INTERCHAI STONE, BISHOP, P418, N3, P385.	NGE, P418, CHURCH STREET, VR PLANK
		ROAD, OFF-RAMP TO MARKET ROAD, ON-RAMP, ONLY OFFLOADING OF PASSENGERS	S IS PERMITTED. THE LOADING OF
12.10	22065P22065P00	0052043 - MPUMALANGA TO HAMMERSDALE	
	TURN KELY RÓA	MPUMALANGA TAXI RANK ON MEYIWA MAIN ROAD, TURN LEFT 2011 STREET, TURN R AD, TURN LEFT ANDERSON ROAD ELANGENI INDUSTRIES AND RETURN BACK ON THE S INCLUDING EMALANGENI)	IGHT 74095 STREET, TURN RIGHT P385, RIGHT SAME ROUTE TO ALL UNITS WITHIN
12.11	22065P2206RK00	0052046 - MPUMALANGA TAXI RANK TO PINETOWN.	
	N3, LEFT M13, P	ALANGA TAXI RANK ON MEYIWA MAIN ROAD, TURN LEFT 2011 STREET, TURN RIGHT 74 ASS EVERTON, MAYTIME STORES, KLOOF, LEFT TURN OLD MAIN ROAD, RIGHT ANDER L STREET BUS RANK AND RETURN BACK ON THE SAME ROUTE TO ALL UNITS WITHIN N	SON ROAD, LEFT TURN STANFIELD LANE,

×.		transnart		0 A 35775	
2		transport Department:		GAZETTE	
2		Transport		LGKZNG39-2020-JAN	
	SALE SALE	Province of KwaZulu-Natal		REGION: ALL	
1)	Application Nur	nber: APP0120660	2)	Gazette Number: LGKZNG39-2020-JAN	
3)	Applicant: SP M ID NO. 7201125		4)	Applicant Address: 159 GLEN ROAD	
		TOR-MANOR TAXI ASSOCIATION		MONTCLAIR DURBAN 4004	
5)	Existing Licenc ID NO. NOT APP	e Holder: NOT APPLICABLE PLICABLE	6)	Existing Licence Holder Address: NOT APPLICABLE	
7)	Type of applica	tion: NEW OPERATING LICENCE	8)	Operating Licence Number: NOTAVAILABLE	
9)	Vehicle Type: N	IINIBUS	10)	1 X 15 (SEATED) + 0 (STANDING)	
11)	Region: DURBA				
12.1		0047727 - CATO MANOR TO DURBAN			
	ROUTE 2				
	INWARD JOURN FROM RANK NO	IEY 9. 70 (DURBAR ROAD) CATO MANOR TO DURBAN	N (VICTORIA STREET	TAXI STOP)	
	HIGHWAY, LEFT THE N3, LEFT IN ROAD, INTO WE	INTO BRICKFIELD ROAD, LEFT INTO RANDLES ITO AN OFF-RAMP T BEREA ROAD NORTH, RIGH	ROAD, LEFT INTO AN HT INTO BOTANIC GA	IS ROAD, LEFT INTO BELLAIR ROAD, RIGHT INTO JAN SMUTS I ONRAMP TO THE WESTERN FREEWAY (N3), EASTBOUND, ALONG RDENS ROAD, LEFT INTO BEREA ROAD SOUTH, INTO BEREA RIGHT INTO VICTORIA STREET TO THE END OF POINT ON VICTORIA	
	ALTERNATIVE - ROUTE FROM RANK NO.70 ON DUNBAR ROAD ALONG DUNBAR ROAD, LEFT INTO BOOTH ROAD INTO FRANCOIS ROAD, LEFT INTO UMBILO ROAD [RIGHT IN BEREA ROAD INTO WEST STREET OR INTO GALE STREET, RIGHT INTO MOORE ROAD, LEFT INTO WARWICK AVENUE (ALONG WARWICK AVENUE, LEFT INTO CANONGATE ROAD AND PROCEED TO CANONGATE SOUTH TAXI RANK) OR (RIGHT INTO WEST STREET)] - LEFT INTO FIELD STREET, LE INTO QUEEN STREET, RIGHT INTO VICTORIA STREET TO THE END POINT ON VICTORIA STREET OPPOSITE SOLDIERS WAY BUS RANK.				
	_	ROM PICKING UP ALONG BEREA ROAD SOUTH			
12.2		0047783 - DURBAN METRO TO DURBAN METRO			
	INWARD JOURN FROM RANK NC	IEY 9.70 (DUNBAR ROAD) CATO MANOR TO DURBAN	I (CANONGATE SOUT	H TAXI RANK)	
	HIGHWAY, LEFT ALONG THE N3,	INTO BRICKFIELD ROAD, LEFT INTO RANDLES LEFT INTO AN OFF-RAMP TO BEREA ROAD NO	ROAD, LEFT INTO AN RTH, ALONG BEREA	IS ROAD, LEFT INTO BELLAIR ROAD, RIGHT INTO JAN SMUTS N ON-RAMP TO THE WESTERN FREEWAY, (N3), EASTBOUND, (N3), ROAD NORTH, INTO OLD DUTCH ROAD, RIGHT INTO MARKET THE END POINT AT CANONGATE SOUTH TAXI RANK.	
	RETURN JOURN FROM CANONG	IEY ATE ROAD SOUTH TAXI RANK (DURBAN) TO ST	ARTING POINT: RANI	NO:70 (DURBAR ROAD) CATO MANOR.	
	ROAD, RIGHT IN			AN OFF-RAMP TO BRICKFIELD ROAD, LEFT INTO BRICKFIELD VIGGINS ROAD, LEFT INTO DUNBAR ROAD, ALONG DUNBAR ROAD	
	RETURN JOURN FROM VICTORIA	IEY A STREET TAXI STOP TO STARTING POINT: RAN	IK NO:70 (DUNBAR R	DAD) CATO MANOR.	
	CANONGATE RO RIGHT INTO JAN	DAD, INTO THE WESTERN FREEWAY (N3) WEST	BOUND, LEFT INTO A	ITO RUSSEL STREET, LEFT INTO LEOPOLD STREET, INTO IN OFF-RAMP TO BRICKFIELD ROAD, LEFT INTO BRICKFIELD ROAD, S ROAD, LEFT INTO DUNBAR ROAD, ALONG DUNBAR ROAD AND	
12.3	FROM RANK NC LEFT INTO UMK ROAD, AND PRO HIGHWAY, LEFT ALONG THE N3,	UBAAN DRIVE, RETURN ALONG UMKUBAAN DR DCEED ALONG BELLAIR ROAD TO THE RANK ON INTO BRICKFIELD ROAD, LEFT INTO RANDLES	OSS OVER BOOTH R IVE, RIGHT INTO RID N BELLAIR ROAD, AN ROAD, LEFT INTO AN	TE SOUTH) OAD, INTO RIDGE VIEW ROAD, LEFT INTO SUNDERLAND ROAD, GE VIEW ROAD, RIGHT INTO BOOTH ROAD, LEFT INTO BELLAIR D PROCEED ALONG BELLAIR ROAD, RIGHT INTO JAN SMUTS N ON-RAMP TO THE WESTERN FREEWAY (N3), EASTBOUND, H ROAD, RIGHT INTO MARKET STREET, RIGHT INTO LEOPOLD	
		REET, RIGHT INTO VICTORIA STREET TO THE E		EA ROAD, INTO WEST STREET, LEFT INTO FIELD STREET, LEFT RIA STREET OPPOSITE SOLDIERS WAY BUS RANK AND RETURN	
	FROM PICK UP CANONGATE RO RIGHT INTO JAN	DAD INTO THE WESTERN FREEWAY (N3), WEST	EN STREÈT, RIGHT IN BOUND, LEFT INTO A	OAD) CATO MANORS. ITO RUSSEL STREET, LEFT INTO LEOPOLD STREET, INTO IN OFF-RAMP TO BRICKFIELD ROAD, LEFT INTO BRICKFIELD, S ROAD, LEFT INTO DUNBAR ROAD, ALONG DUNBAR ROAD AND	
	INTO GALE STREET, RIGHT INTO MOORE ROAD, LEFT INTO WARWICK AVENUE, [ALONG WARWICK AVENUE, LEFT INTO CANONGATE ROAD AND PROCEED TO CANONGATE SOUTH TAXI RANK] AND RETURN AS PER 4.2				
	AN OFF-RAMP T RIDGE VIEW RC	O BRICKFIELD ROAD, RIGHT INTO JAN SMUTS I	HIGHWAY, LEFT INTO DUMKUBAAN DRIVE,	REEWAY N3, WESTBOUND, LEFT INTO CANONGATE ROAD, INTO ) BELLAIR ROAD PROCEED LEFT INTO BOOTH ROAD, LEFT INTO RETURN ALONG UMKUBAAN DRIVE, RIGHT INTO RIDGE VIEW ) ON DUNBAR ROAD.	

×.	× 1 4		
		transport	GAZETTE
Q2		Department:	LGKZNG39-2020-JAN
		Transport	REGION: ALL
	ASSUMME SAME	Province of KwaZulu-Natal	REGION. ALL
12.4	21004R21004R0	0049190 - DURBAN METRO TO DURBAN MET	RO
	INTO THE N3, W	S WAY TAXI RANK, RIGHT INTO FIELD STRE	ET, LEFT INTO LEOPOLD STREET, ALONG LEOPOLD STREET, INTO CANNONGATE ROAD, RAMP TO THE N2, ALONG THE N2, LEFT INTO INANDA ROAD OFF RAMP, LEFT INTO INANDA R ANY OF THE ABOVE ROUTES.
12.5	239GUT2001840	00047779 - PUTNEY PLACE (ENSIMBINI) TO D	JRBAN TAXI RANK
	ENSIMBINI (PUT	NEY PLACE) TO DURBAN (VICTORIA STREE	TAXI STOP).
	INTO BOROUGH INTO BRICKFIEL INTO AN OFF-RA	HROAD, LEFT INTO DUNBAR ROAD, RIGHT IN LD ROAD, LEFT INTO RANDLES ROAD, LEFT AMP TO BEREA ROAD NORTH, RIGHT INTO E NTO FIELD STREET, LEFT INTO QUEENS STF	SIAN AVENUE AND PUTNEY PLACE/STAFFORD CRESCENT, ALONG NUBIAN AVENUE, LEFT ITO WIGGINS ROAD, LEFT INTO BELLAIR ROAD, RIGHT INTO JAN SMUTS HIGHWAY LEFT NTO AN ON-RAMP TO THE WESTERN FREEWAY (N3)EASTBOUND, ALONG THE N3, LEFT OTANIC GARDENS ROAD, LEFT INTO BEREA ROAD SOUTH, INTO BEREA ROAD INTO WEST REET, RIGHT INTO VICTORIA STREET TO THE END POINT OF VICTORIA STREET OPPOSITE
	ALTERNATIVE		
	RIGHT INTO BO BEREA ROAD IN LEFT INTO CAN INTO QUEEN ST JOURNEY - FRC NUBIAN AVENU RIGHT INTO WIG BEREA ROAD N	ROUGH ROAD, RIGHT INTO DUNBAR ROAD, ITO WEST STREET OR INTO GALE STREET, I ONGATE ROAD AND PROCEED TO CANONG, IREET, RIGHT INTO VICTORIA STREET TO TH MM ENSIMBINI (PUTNEY PLACE) TO DURBAN E AND PUTNEY PLACE/STAFFORD CRESCEN GGINS ROAD, LEFT INTO AN ON-RAMP TO TH	BIAN AVENUE AND PUTNEY PLACE/STAFFORD CRESCENT, ALONG NUBIAN AVENUE, LEFT INTO BOOTH ROAD, INTO FRANCOIS ROAD, LEFT INTO UMBILO ROAD (RIGHT INTO RIGHT INTO MOORE ROAD, LEFT INTO WARWICK AVENUE (ALONG WARWICK AVENUE, ATE SOUTH TAXI RANK) OR RIGHT INTO WEST STREET; LEFT INTO FIELD STREET, LEFT IE END POINT ON VICTORIA STREET OPPOSITE SOLDIER'S WAY BUS RANK. INWARD (CANONGATE SOUTH TAXI RANK)FROM THE STARTING POINT AT THE INTERSECTION OF IT, ALONG NUBIAN AVENUE, LEFT INTO BOROUGH ROAD, LEFT INTO DUNBAR ROAD, IE WESTERN FREEWAY(N3), EASTBOUND, ALONG THE N3, LEFT INTO AN OFF-RAMP TO MARKET ROAD, RIGHT INTO LEOPOLD STREET, INTO CANONGATE ROAD AND PROCEED IK.
	RESTRICTED F	ROM PICKING UP ALONG BEREA ROAD SOU	'H AND WEST STREET.
	RETURN		
	WESTBOUND LE ROAD, RIGHT IN END POINT AT T	EFT INTO AN OFF-RAMP TO BRICKFIELD ROAND WIGGINS ROAD. LEFT INTO DUNBAR RO	IBINI (PUTNEY PL.) INTO CANONGATE ROAD, INTO THE WESTERN FREEWAY, (N3), D, LEFT INTO BRICKFIELD ROAD, RIGHT INTO JAN SMUTS HIGHWAY, LEFT INTO BELLAIR AD, RIGHT INTO BOROUGH ROAD, RIGHT INTO NUBIAN AVENUE AND PROCEED TO THE D PUTNEY PLACE AND STAFFORD CRESCENT. D STARTING POINT: ENSIMB.
12.6	KZPRERC27162	78 - CATO MANOR TO ALBERT LUTHULI HOS	PITAL
	CRESCENT, LEF ZWELABASHA F UMKHUMBANE MNGOMEZULU, ROAD, RIGHT T CRESCENT, RIG SUNDERLAND, I SAME ROUTE.	FT TO REDMOR ROAD, RIGHT TO BOWOOD ( ROAD AND RETURN ON ZWELABASHA ROAD DRIVE AND RETURN ON UMKHUBANE DRIVE LEFT TO RIDGEVIEW ROAD, LEFT TO BOTH O SUNDERLAND ROAD, RIGHT TO BRAMCOT SHT TO GRANBY PLACE, RETURN ON THE CI RIGHT TO BOOTH ROAD, RIGHT TO BELLAIR	NDERLAND ROAD, RIGHT TO HOPEWELL ROAD, RIGHT TO LEY ROAD, LEFT TO BOWOOD RESCENT, LEFT TO UPHILL ROAD, LEFT TO UMKHUMBANE DRIVE, RIGHT TO RIGHT TO UMKHUMBANE DRIVE, RIGHT TO TUTU MNGADI CIRCLE, RIGHT TO , LEFT TO RIDGEVIEW ROAD, RIGHT TO RUSSEL DLADLA ROAD, RETURN ON THE CIRCLE OF BOTHI DLADLA ROAD, LEFT TO RIDGEVIEW E ROAD, RIGHT TO SUNDERLAND ROAD, LEFT TO AUM ROAD, RIGHT TO BOWOOD RCLE OF GRANBY CRESCENT, LEFT TO BOWOOD ROAD, LEFT TO AUM ROAD, LEFT TO ROAD, LEFT TO NIGELA ROAD TO ALBERT LUTHULI TAXI RANK AND RETURN ON THE
12.7	KZPRERC27163	27 - CATO MANOR TO PINETOWN	
			O WIGGENS ROAD, LEFT TO BELLAIR ROAD, LEFT TO JAN SMUTHS AVENUE, LEFT TO ST SENGERS, LEFT TO MOODIE STREET, RIGHT TO HILL STREET TAXI RANK.
	RETURN ROUTE	Ē	
			LEFT TO CHAPEL STREET, RIGHT TO CROMPTON ROAD INTO M13, OFF-RAMP TO M13, LEFT TO DUNBAR ROAD AND PROCEED TO RANK NO. 70 IN CATO MANOR.

		transport		GAZETTE
2		Department:		
		Transport		LGKZNG39-2020-JAN
	SULLE SULLE	Province of KwaZulu-Natal		REGION: ALL
1)	Application Num	nber: APP0120661	2)	Gazette Number: LGKZNG39-2020-JAN
3)	Applicant: TM N ID NO. 54072507		4)	Applicant Address: PO BOX317
		PUMALANGA AND DISTRICT TAXI ASSOCIATION		HAMMARSDALE
5)	Existing Licence	e Holder: SS MAKHAYE	6)	3700 Existing Licence Holder Address:
,	ID NO. 48040457		•,	8 HULLETS ROAD ELANGENI
				HAMMERSDALE
				3700
7)	Type of applicat	tion: DECEASED TRANSFER	8)	Operating Licence Number: LGKZN1503001052
9)	Vehicle Type: M		10)	1 X 22 (SEATED) + 0 (STANDING)
11)	Region: DURBA			
12.1		0052034 - MPUMALANGA TAXI RANK TO CATO RIDGE AND A		
		ANGA TAXI RANK – MEYIWA MAIN ROAD, TURN LEFT 2011 S 423 / EDDY HAGAN, DRIVE INTO CATO RIDGE ABBATTOIR TA		URN RIGHT 74095 STREET, TURN LEFT P385 BECOMING R103/P1- AND RETURN BACK ON THE SAME ROUTE.
12.2	22065P22065F10052033 - MPUMALANGA – CAMPERDOWN.			
	INBOUND: FROM MPUMALANGA. ROUTE: P385, N3, P418, CHURCH STREET, VR PLANK SQUARE TO CAMPERDOWN TAXI RANK – ADJACENT TO CAMPERDOWN STATION (KPC 0021).			
		OM CAMPERDOWN TAXI RANK – ADJACENT TO CAMPERDO NK SQUARE, SHEPSTONE, BISHOP, P418, N3, P385 TO MPU!		
12.3	22065P22065P00052035 - MPUMALANGA TAXI RANK TO UMLAAS ROAD.			
	P385, TURN LEF			URN LEFT 2011 STREET, TURN RIGHT 74095 STREET, TURN LEFT
	MEYIWA MAIN R	OAD.		GE OFF-RAMP – JOIN R103, TURN RIGHT GEORGEDALE ROAD,
12.4		RDOWN, CATO RIDGE, GEORGEDALE DESTINATION MPUM 0052039 - MPUMALANGA TAXI RANK TO ESTCOURT.	ALANGA	TOWNSHIP (ALL SECTIONS INCLUDING EMALANGENI).
	INBOUND: FROM MPUMALANGA TAXI RANK, TURN RIGHT TO MEYIWA MAIN ROAD, GEORGEDALE ROAD, JOIN R103,N3, OFF RAMP ESTCOURT,			
	HARDING STREET, ALEXANDRA STREET TO ESTCOURT TAXI RANK.			
	OUTBOUND: FROM ESTCOURT TAXI RANK – ALEXANDRA STREET – HARDING STREET TO R103, JOIN N3 DURBAN, MPUMALANGA, INCHANGA, C RIDGE, OFF RANK JOIN R103, TURN RIGHT GEORGEDALE ROAD – MEYIWA MAIN ROAD TO MPUMALANGA TOWNSHIP (ALL SECTIONS AND EMALANGENI).			
12.5	22065P22019O1	0052040 - MPUMALANGA TAXI RANK TO MATATIELE.		
		/I MPUMALANGA TAXI RANK, TURN RIGHT TO MEYIWA ROAE BURG, AND TURN OFF TO R56 UMLAAS ROAD.	), TURN	LEFT TO GEORGEDALE ROAD, JOIN R103, N3 TO
	ROUTE: RICHMO	DND, IXOPO, UMZIMKHULU, KOSTAD TO OFFLOAD MATATIEI	LE, MARI	KET STREET, STATION ROAD, INTO MATATIELE TAXI RANK.
		OUTBOUND: FROM MATATIELE TAXI RANK, STATION ROAD, MARKET ROAD, 56 TO UMLAAS ROAD ROUTE: UMLAAS ROAD, CAMPERDOWN, CATO RIDGE GEORGEDALE TO MPUMALANGA TOWNSHIP AND EMALANGENI.		
12.6	22065K2206R400	0052047 - MPUMALANGA TO WESTMEAD.		
	PASS MARIANH	FROM MPUMALANGA TAXI RANK ON MEYIWA MAIN ROAD, TURN LEFT 2011 STREET, TURN RIGHT 74095 STREET, TURN RIGHT P385, TURN RIGHT N3, PASS MARIANHILL TOLL PLAZA, LEFT RICHMOND ROAD, LEFT WESTMEAD ROAD, LEFT ALEXANDER ROAD, RIGHT TRAFFORD ROAD, LEFT RICHMOND ROAD, LEFT SWANFIELD ROAD, LEFT INTO TAXI HOLDING ON COMMERCIAL ROAD AND RETURN BACK ON THE SAME ROUTE TO ALL UNITS WITHIN MPUMALANGA		
12.7	22065K2206LS00	0052048 - MPUMALANGA TAXI RANK TO DURBAN.		
	PASS MARRIAN	FROM MPUMALANGA TAXI RANK ON MEYIWA MAIN ROAD, TURN LEFT 2011 STREET, TURN RIGHT 74095 STREET, TURN RIGHT P385, TURN RIGHT N3, PASS MARRIANHILL TOLL PLAZA, OR N3, LEFT M13, LEFT OLD MAIN ROAD PINETOWN, RIGHT STAPLETON ROAD, LEFT M13, LEFT N3, TURN LEFT INTO BEREA ROAD NORTH, RIGHT INTO BEREA ROAD, INTO WEST STREET, LEFT TURN RUSSELL STREET AND RANK AT THE INTERSECTION OF RUSSELL STREET AND PINE STREET.		
	ALTERNATIVE R	OUTE.		
	FROM BEREA ROAD NORTH, INTO OLD DUTCH ROAD, INTO ALICE STREET, TURN RIGHT INTO GREY STREET, BECOMING BROAD STREET, RIGHT TURN SMITH STREET, RIGHT TURN RUSSELL STREET AND PROCEED TO RANK AS ABOVE, RETURN TRIP – FROM RANK AT THE INTERSECTION OF PINE STREET, LEFT TURN INTO N3, FROM THE N3 DRIVE BACKWARDS ON THE SAME ROUTE AS THE FORWARD TRIP.			

		<b>transport</b> Department: Transport Province of KwaZulu-Natal	GAZETTE LGKZNG39-2020-JAN REGION: ALL
12.8	22065P22068T10	052032 - MPUMALANGA - PIETERMARITZBURG	(VIA CHURCH STREET).
		I MPUMALANGA, P385, N3, N3/P338 (UMLAAS R KWANA (EAST), BOOM STREET TO BOOM / RET	OAD) INTERCHANGE, N3, MARKET ROAD INTERCHANGE, N3, BHAMBATHA (GREYTOWN), IEF TAXI TERMINAL (KPC0013).
		DM BOOM / TAXI TERMINAL (KPC0013), BOOM S IANGE, N3, P385.	TREET, MASUKWANA STREET (EAST), ECHO ROAD, ORTHMANN, N3, N3/P338 (UMLAAS
	ALTERNATIVE -	INBOUND	
			PERDOWN TAXI RANK KPX0021, VR PLANK SQUARE, SHEPSTONE, BISHOP, P418, N3 / RCHANGE, N3, BHAMBATHA (GREYTOWN), CHURCH STREET, MASUKWANA (EAST),
	(B) P385, N3, P41 P338 (UMLAAS R		PERDOWN TAXI RANK KPX 0021), VR PLANK SQUARE, SHEPSTONE, BISHOP, P418, N3 / RCHANGE, N3, ARMITAGE, CHATTERTON, BOSHOFF, BOOM STREET, RETIEF STREET,
	ALTERNATIVE -	OUTBOUND,	
		ET, MASUKWANA (EAST), ECHO, ORTHMANN, N STONE, BISHOP, P418, N3, P385.	3, N3 / P338 (UMLAAS ROAD) INTERCHANGE, P418, CHURCH STREET, VR PLANK
		ROAD, OFF-RAMP TO MARKET ROAD, ON-RAM LONG THIS SECTION OF THE ROUTE IS NOT PI	IP, ONLY OFFLOADING OF PASSENGERS IS PERMITTED. THE LOADING OF RMITTED.
12.9	22065P22065P00	052043 - MPUMALANGA TO HAMMERSDALE	
	TURN KELY RÓA	MPUMALANGA TAXI RANK ON MEYIWA MAIN R .D, TURN LEFT ANDERSON ROAD ELANGENI IN INCLUDING EMALANGENI)	OAD, TURN LEFT 2011 STREET, TURN RIGHT 74095 STREET, TURN RIGHT P385, RIGHT DUSTRIES AND RETURN BACK ON THE SAME ROUTE TO ALL UNITS WITHIN
12.10	22065P2206RK00	0052046 - MPUMALANGA TAXI RANK TO PINETO	WN.
	N3, LEFT M13, P/	ASS EVERTON, MAYTIME STORES, KLOOF, LEF	URN LEFT 2011 STREET, TURN RIGHT 74095 STREET, TURN RIGHT P385, TURN RIGHT T TURN OLD MAIN ROAD, RIGHT ANDERSON ROAD, LEFT TURN STANFIELD LANE, HE SAME ROUTE TO ALL UNITS WITHIN MPUMALANGA.

		<b>transport</b> Department: Transport Province of KwaZulu-Natal		GAZETTE LGKZNG39-2020-JAN REGION: ALL
1)	Application Num	ber: APP0120662	2)	Gazette Number: LGKZNG39-2020-JAN
3)	Applicant: TH Go ID NO. 97041259 Association: HO		4)	Applicant Address: 203 ARGOSY TOWNSHIP HOPEWELL LOCATION 3760
5)	Existing Licence ID NO. 60050558	Holder: SM GCUMISA 30080	6)	Existing Licence Holder Address: 84 GILBERT ROAD BESLEY 3201
7)	Type of applicati	on: DECEASED TRANSFER	8)	Operating Licence Number: LGKZN0403001807
9)	Vehicle Type: MI	NIBUS	10)	1 X 15 (SEATED) + 0 (STANDING)
11)	Region: UMGUN	GUNDLOVU		
12.1	INBOUND (OUTB	047686 - HOPEWELL TO DURBAN OUND) FROM (ORIGIN): HOPEWELL TAXI RANK P117 FURN) FROM (ORIGIN): DURBAN VIA N3, P338, P117 T		P117, P338, N3 (P400, MR1-1, N3) TO (DESTINATION): DURBAN N): HOPEWELL TAXI RANK P117 (KPX001)
12.2	22068T2100D510	047689 - HOPEWELL TO MATATIELE		
	INBOUND FROM: HOPEWELL TAXI RANK P117 (KPX0001) VIA P117, P338, MR5, DURBAN, CHILLEY, SHEPSTONE, RETURN SHEPSTONE, MR5, (N2) TO MATATIELE. OUTBOUND FROM: MATATIELE VIA (N2), MR5, SHEPSTONE, RETURN SHEPSTONE, CHILLEY, DURBAN, MR5, P388, P117 TO (DESTINATION): HOPEWELL TAXI RANK P117 (KPX0001).			
12.3	22068T2100H300	047690 - HOPEWELL TO PIETERMARITZBURG.		
		HOPEWELL TAXI RANK P117(KPX0001) VIA P117, P3 ES TO EAST(KPC0027).	38, MR5, RICHM	OND, ALEXANDRA, COLLEGE, WEST, BERG TO BERG STREET
		M: BERG STREET RANK NO.4-JAMES TO EAST (KPC) TO HOPEWELL TAXI RANK P117 (KPX001).	0027) VIA BERG	EAST, PIETERMARITZ, WEST, COLLEGE, ALEXANDRA, RICHMOND,
	CONDITIONS: NO	PICKING UP OR SETTING DOWN OF PASSENGERS	BETWEEN EAS	AND FOXHILL ON BOTH FORWARD AND RETURN TRIPS.

Department: Transport Province of KwaZulu-Natal       LGKZNG39-20 REGION: ALL         1)       Application Number: APP0120666       2)       Gazette Number: LGKZNG39-2020- 3)         3)       Applicant: M GOVENDER ID NO. 8310035059083 Association: DOLPHIN COAST TAXI OWNERS ASSOCIATION       4)       Applicant Address: P.O. BOX 385 SHAKASKRAAL 4430         5)       Existing Licence Holder: NOT APPLICABLE ID NO. NOT APPLICABLE       6)       Existing Licence Holder Address: NOT APPLICABLE         7)       Type of application: NEW OPERATING LICENCE 9)       8)       Operating Licence Number: NOTA 10)         11)       Region: ILEMBE       10)       1 X 13 (SEATED) + 0 (STANDING)         11)       Region: ILEMBE       10)       1 X 13 (SEATED) + 0 (STANDING)	L 0-JAN : AVAILABLE
<ul> <li>3) Applicant: M GOVENDER ID NO. 8310035059083 Association: DOLPHIN COAST TAXI OWNERS ASSOCIATION</li> <li>5) Existing Licence Holder: NOT APPLICABLE ID NO. NOT APPLICABLE</li> <li>6) Existing Licence Holder Address: NOT APPLICABLE</li> <li>7) Type of application: NEW OPERATING LICENCE</li> <li>8) Operating Licence Number: NOTA</li> <li>9) Vehicle Type: MINIBUS</li> <li>10) 1 X 13 (SEATED) + 0 (STANDING)</li> <li>11) Region: ILEMBE</li> <li>12.1 2206LS22027Q10047560 - BALLITO TO STANGER FROM BALLITO BUSINESS PARK TAXI RANK (PICK &amp; DROP), ZIMBALI ENTRANCE, BALIITO DRIVE, COMPENSATION BEACH RE</li> </ul>	: AVAILABLE
<ul> <li>ID NO. 8310035059083</li> <li>Association: DOLPHIN COAST TAXI OWNERS ASSOCIATION</li> <li>5) Existing Licence Holder: NOT APPLICABLE ID NO. NOT APPLICABLE</li> <li>6) Existing Licence Holder Address: NOT APPLICABLE</li> <li>7) Type of application: NEW OPERATING LICENCE</li> <li>8) Operating Licence Number: NOTA</li> <li>9) Vehicle Type: MINIBUS</li> <li>10) 1 X 13 (SEATED) + 0 (STANDING)</li> <li>11) Region: ILEMBE</li> <li>12.1 2206LS22027Q10047560 - BALLITO TO STANGER FROM BALLITO BUSINESS PARK TAXI RANK (PICK &amp; DROP), ZIMBALI ENTRANCE, BALIITO DRIVE, COMPENSATION BEACH RE</li> </ul>	AVAILABLE
<ul> <li>5) Existing Licence Holder: NOT APPLICABLE ID NO. NOT APPLICABLE</li> <li>6) Existing Licence Holder Address: NOT APPLICABLE</li> <li>7) Type of application: NEW OPERATING LICENCE</li> <li>8) Operating Licence Number: NOTA</li> <li>9) Vehicle Type: MINIBUS</li> <li>10) 1 X 13 (SEATED) + 0 (STANDING)</li> <li>11) Region: ILEMBE</li> <li>12.1 2206LS22027Q10047560 - BALLITO TO STANGER FROM BALLITO BUSINESS PARK TAXI RANK (PICK &amp; DROP), ZIMBALI ENTRANCE, BALIITO DRIVE, COMPENSATION BEACH RE</li> </ul>	AVAILABLE
9)       Vehicle Type: MINIBUS       10)       1 X 13 (SEATED) + 0 (STANDING)         11)       Region: ILEMBE       10)       1 X 13 (SEATED) + 0 (STANDING)         12.1       2206LS22027Q10047560 - BALLITO TO STANGER FROM BALLITO BUSINESS PARK TAXI RANK (PICK & DROP), ZIMBALI ENTRANCE, BALIITO DRIVE, COMPENSATION BEACH RE	
11)         Region: ILEMBE           12.1         2206LS22027Q10047560 - BALLITO TO STANGER FROM BALLITO BUSINESS PARK TAXI RANK (PICK & DROP), ZIMBALI ENTRANCE, BALIITO DRIVE, COMPENSATION BEACH RE	
12.1 2206LS22027Q10047560 - BALLITO TO STANGER FROM BALLITO BUSINESS PARK TAXI RANK (PICK & DROP), ZIMBALI ENTRANCE, BALIITO DRIVE, COMPENSATION BEACH RO	
FROM BALLITO BUSINESS PARK TAXI RANK (PICK & DROP), ZIMBALI ENTRANCE, BALIITO DRIVE, COMPENSATION BEACH R	
TOWNSHIP, GLENDALE, R102 TO ETETE TOWNSHIP, SHAVIN'S TRANING STORE, R102 TO STANGER TOWN CENTRE AND RET TO BALLITO BUSINESS PARK TAXI RANK.	0
12.2 KZPRERC2735486 - BALLITO TO SHAKASKRAAL (SHAYAMOYA).	
FROM BALLITO TAXI RANK TURN RIGHT INTO MOFFAT DRIVE, TURN LEFT AT ROBOTS ONTO BALLITO DRIVE, CONTINUE AL LEFT TO JOIN N2, PROCEED ALONG THE N2 TOWARDS UMHLALI, TURN LEFT AT THE STOP STREET AFTER OFF-RAMP, PRO RIGHT ONTO THE R102 TOWARDS SHAKASKRAAL. DROP OFF AND PICK UP PASSENGERS AT SHAKASKRAAL RANKING FAC SHAKASKRAAL POST OFFICE. PROCEED ALONG THE R102 FROM SHAKASKRAAL TO TURN LEFT ONTO CEMETRY LANE. DR PASSENGERS. PROCEED INTO SHAYAMOYA TOWNSHIP. DROP AND PICK UP PASSENGERS INSIDE SHAYAMOYA TOWNSH FROM SHAYAMOYA TOWNSHIP, TURN LEFT ONTO THE R102 TOWARDS STANGER. PROCEED ALONG THE R102 TO STANGE PICK UP PASSENGERS. RETURN TO BALLITO TAXI RANK ON THE SAME ROUTE PICKING AND DROPPING OF PASSENGERS.	OCEED TO UMHLALI, TURN CILITY OPPOSITE ROP OFF AND PICK UP HIP RETURN TO THE R102 SER CBD. DROP OFF AND
12.3 KZPRERC2735535 - BALLITO TO PORT ST JOHNS	
FROM BALLITO TAXI RANK TURN LEFT ONTO MOFFAT DRIVE, TURN LEFT AT ROBOTS ONTO BALLITO DRIVE CONTINUE ON ON N2 TOWARDS TONGAAT TOLL. PROCEED THROUGH TOLL TOWARDS SOUTH COAST, PASSING AMANZIMTOTI, UMKOMA BEACH, HIBBERDENE, PORT SHEPSTONE, MARGATE, SOUTHBROOM, PORT EDWARD, BIZANA, NDELA, FLAGSTAFF, HOLY C MKAMBATI, NDENGANE, LUSIKISIKI, TILONGO, PORT ST JOHNS, LIBODE, NGQELENI AND UMTHATHA. DROP OFF AND PICK TAXI RANK ON THE SAME ROUTE. PICK UP AND DROP OFF	IAAS, PARK RYNIE, IFAFA CROSS MISSION,
12.4 KZPRERC2735584 - BALLITO TO ETETE (KHALAFUKWE).	
FROM BALLITO TAXI RANK TURN RIGHT ONTO MOFFAT DRIVE TURN LEFT AT ROBOT ONTO BALLITO DRIVE, CONTINUE ON LEFT TO JOIN N2. PROCEED ALONG TE N2 TOWARDS UMHLALI TURN LEFT AT STOP STREET AFTER OFF-RAMP PROCEED TURN RIGHT ONTO R102 TOWARDS SHAKASKRAAL CONTINUE ALONG THE R102 TURN RIGHT OFF THE R102 INTO KHALAFU ORDINATES OFF TURN OFF – 29.420038, 31.238260.) DROP OFF AND PICK UP PASSENGERS IN KHALAFUKWE TOWNSHIP, TH TURN RIGHT ONTO THE R102 PROCEED ALONG THE R102 TO STANGER CBD. DROP OFF AND PICK UP PASSENGERS. RET TO BALLITO TAXI RANK. PICKUP AND DROP OFF PASSENGERS.	) TO UMHLALI ROBOTS. FUKER TOWNSHIP (GPS CO- THEN RETURN TO THE R102
12.5 KZPRERC2735633 - BALLITO TO PIETERMARITZBURG.	
FROM BALLITO TAXI RANK, TURN RIGHT ONTO MAFFAT DRIVE. TURN LEFT AT THE ROBOT ONTO BALLITO DRIVE CONTINU TURN RIGHT ONTO N2 TOWARDS TONGAAT TOLL PLAZA. PROCEED ALONG THE N2. TAKE N3 PIETERMARITZBURG OFF RA ALONG THE N3. PASS PINETOWN AND HLLCREST CONTINUING TOWARDS PIETERMARITZBURG. TAKE PIETERMARITZBURG N3. PROCEED TO PIETERMARITZBURG CBD. DROP OFF AND PICK UP PASSENGERS. RETURN TO BALLITO ON THE SAME I PICK UP PASSENGERS.	RAMP FROM N2 CONTINUE
12.6 KZPRERC2735682 - BALLITO TO GREYTOWN.	
FROM BALLITO TAXI RANK, TURN RIGHT ONTO MOFFAT DRIVE. TURN LEFT AT THE ROBOT ONTO BALLITO DRIVE CONTINU TURN RIGHT ONTO N2 TOWARDS UMHLALI. TURN LEFT AT UMHLALI OFF RAMP. TURN LEFT AT STOP STREET AFTER OFF UMHLALI ROBOTS. TURN RIGHT ONTO THE R102 TOWARDS SHAKASKRAAL. CONTINUE ALONG R102 TO STANGER. TURN PROCEED ALONG R74 TO GREVTOWN TAXI RANK. DROP OFF AND PICK UP PASSENGERS. RETURN TO BALLITO TAXI RANI DROP OFF AND PICK UP PASSENGERS.	F RAMP. PROCEED TO N LEFT ONTO R74.
12.7 KZPRERC2735731 - BALLITO TO SHEFFIELD (NEW).	
FROM BALLITO TAXI RANK, TURN RIGHT ONTO MOFFAT DRIVE. TURN RIGHT AT THE ROBOT ONTO BALLITO DRIVE. PROCE BEACH ROAD. TURN LEFT ONTO COMPENSATION BEACH ROAD, CONTINUE ALONG COMPENSATION BEACH ROAD, TURN L CRESCENT WHICH BECOMES OCEAN DRIVE. CONTINUE ALONG OCEAN DRIVE WHICH BECOMES HULETT DRIVE. CONTINU WHICH BECOMES SALT ROCK ROAD. PROCEED TO SHEFFIELD BEACH. PICK AND DROP OFF PASSENGERS. PROCEED TO U RIGHT ONTO R102 TOWARDS SHAKASKRAAL. PROCEED ALONG THE R102 TO STANGER. DROP OFF AND PICK UP PASSENG THE SAME ROUTE TO BALLITO. PICK AND DROP OFF PASSENGERS.	LEFT ONTO DOLPHIN IUE ALONG HULLET DRIVE UMHLALI ROBOTS. TURN
12.8 KZPRERC2735780 - BALLITO TO GROUTVILLE/MALENDE (NEW).	
FROM BALLITO TAXI RANK TURN RIGHT ONTO MOFFAT DRIVE.TURN LEFT AT THE ROBOTS ONTO BALLITO DRIVE. CONTINU TURN LEFT TO JOIN N2. PROCEED ALONG N2 TOWARDS UMHLALI. TURN LEFT AT THE OFF RAMP TO UMHLALI. TURN LEFT AFTER THE OFF RAMP. PROCEED TO UMHLALI ROBOT TURN RIGHT ONTO THE R102 TOWARDS SHAKASKRAAL. CONTINUE LEFT OPPOSITE GROUTVILLE HIGH SCHOOL (GPS CO-ORDINATES OF TURN OF : -29.397796,31.251870). DROP OFF AND PIC CONTINUE TO MALENDE. DROP OFF AND PICK UP PASSENGERS. EXIT THROUGH NOKUKHANYA LUTHULI STREET. RETUR LEFT ONTO THE R102 TOWARDS STANGER. PROCEED ALONG THE R102 TO STANGER CBD. DROP OFF AND PICK UP PASS SAME ROUTE TO THE BALLITO TAXI RANK. PICK UP AND DROP OFF PASSENGERS.	FT AT THE STOP STREET E ALONG THE R102. TURN PICK UP PASSENGERS. JRN TO THE R102. TURN
12.9 KZPRERC2735829 - BALLITO TO WATERLOO/ VERULAM FROM BALLITO TAXI RANK, TURN LEFT ONTO MOFFAT DRIVE. TURN RIGHT ONTO BALLITO DRIVE. CONTINUE ALONG BALLI ROBOTS ONTO M4. PROCEED ON M4 TOWARDS UMDLOTI. TAKE LEFT OFF RAMP. TURN RIGHT AFTER THE OFF RAMP ONTO M27 TOWARDS WATERLOO. DROP OF AND PICK UP PASSENGERS. PROCEED TO VERULAM CBD. DROP OF AND PICK UP PA BALLITO TAXI RANK ON THE SAME ROUTE. PICK UP AND DROP OFF PASSENGERS.	TO M27. PROCEED ALONG

		transport	GAZETTE
2		Department:	
		Transport	LGKZNG39-2020-JAN
	ANSWER SAUTE	Province of KwaZulu-Natal	REGION: ALL
12.10	KZPRERC27358	78 - BALLITO TO DARNALL.	
	LEFT TO JOIN N PROCEED TO U LEFT ONTO D15 SUGAR MILL. DF	2. PROCEED ALONG THE N2 TOWARDS UMHL MHLALI ROBOTS. TURN RIGHT ONTO THE R10 9 CROSS RAILWAY BRIDGE. PICK UP AND DR0	E. TURN LEFT AT ROBOT ONTO BALLITO DRIVE. CONTINUE ALONG BALLITO DRIVE. TURN LI. TURN LEFT AT UMHLALI OFF RAMP.TURN LEFT AT STOP STREET AFTER OFF RAMP. 2 TOWARDS SHAKASKRAAL. PROCEED ALONG THE R102 PASSING STANGER. TURN 0P OFF PASSENGERS. PROCEED TO TURN RIGHT. CROSS BRIDGE TOWARDS HULLET TO THE R102 VIA SAME ROUTE. RETURN TO BALLITO TAXI RANK ON THE SAME ROUTE.
12.11	KZPRERC27359	27 - BALLITO TO ETETE (BALCOMB) (NEW)	
	TURN LEFT TO S OFF RAMP. PRO ETETE BALCOM BALCOMB TOWI	JOIN N2. PROCEED ALONG N2 TOWARDS UMH CCEED TO UMHLALI ROBOT. TURN RIGHT ONT IB TOWNSHIP (GPS CO-ORDINATES OF TURN ( NSHIP. DROP OF AND PICK UP PASSENGERS &	E. TURN LEFT AT ROBOTS ONTO BALLITO DRIVE. CONTINUE ALONG BALLITO DRIVE. LALI. TURN LEFT AT OFF RAMP TO UMHLALI. TURN LEFT AT THE STOP STREET AFTER D R102 TOWARDS SHAKASKRAAL. CONTINUE ALONG THE R102 THEN TURN LEFT IN DF: -29.411950, 31.244279). DROP OF AND PICK UP PASSENGERS. PROCEED INTO ETETE IND RETURN TO THE R102. TURN LEFT ONTO THE R102. PROCEED ALONG THE R102 TO N ALONG THE SAME ROUTE TO BALLITO TAXI RANK. PICK UP AND DROP OFF
12.12	KZPRERC27359	76 - BALLITO TO DORINGKOP.	
	LEFT TO JOIN N PROCEED TO U GLEDOWMILL R	2. PROCEED ALONG THE N2 TOWARDS UMHL MHLALI ROBOTS. TURN RIGHT ONTO THE R10 OAD, TURN RIGHT ONTO KING SHAKA ROAD F	E. TURN LEFT AT ROBOT ONTO BALLITO DRIVE. CONTINUE ALONG BALLITO DRIVE. TURN ALI. TURN LEFT AT UMHLALI OFF RAMP. TURN LEFT AT STOP STREET AFTER OFF RAMP. 2 TOWARDS SHAKASKRAAL. PROCEED ALONG THE R102 TO STANGER. PROCEED ROCEED ALONG DOESBURGH ROAD. TURN LEFT TO P10 PASS SHAKAMBULA, 3P OF AND PICK UP PASSENGERS. RETURN TO BALLITO TAXI RANK ON THE SAME
12.13	KZPRERC27360	25 - BALLITO TO THEMBENI TWO (NEW)	
	LEFT TO JOIN N TOWARDS D226 AND DROP OF F	12. PROCEED ALONG THE N2 TOWARDS UMVO 3. TURN LEFT ONTO THE D226. DROP OF AND F PASSENGERS. EXIT THEMBENI TWO ON THE D TANGER CBD. DROP OF AND PICK UP PASSEN	E. TURN LEFT AT ROBOT ONTO BALLITO DRIVE. CONTINUE ALONG BALLITO DRIVE. TURN FI TOLL PLAZA. PASS THROUGH UMVOTI TOLL PLAZA AND KEEP LEFT. TAKE OFF RAMP ICK UP PASSENGERS. TURN RIGHT AT PALM LAND B&B TO THEMBENI TWO. PICK UP 226. PROCEED TOWARDS THE R102. TURN RIGHT ONTO THE R102. PROCEED ALONG 3ERS. RETURN ON THE SAME ROUTE TO THE BALLITO TAXI RANK. PICK UP AND DROP
12.14	KZPRERC27360	74 - BALLITO TO THEMBENI ONE (NEW)	
	TURN LEFT TO C OFF RAMP. PRO SHAKASKRAAL AND PICK UP PA	JOIN N2. PROCEED ALONG THE N2 TOWARDS CCEED TO UMHLALI ROBOTS. TURN RIGHT ON AND ETETE. TURN RIGHT JUST AFTER GROUT ASSENGERS AND RETURN TO THE R102. TURN	E. TURN LEFT AT ROBOTS ONTO BALLITO DRIVE. CONTINUE ALONG BALLITO DRIVE. JMHLALI. TURN LEFT AT OFF RAMP TO UMHLALI.TURN LEFT AT STOP STREET AFTER TO THE R102 TOWARDS SHAKASKRAAL. CONTINUE ALONG THE R102 PASSING VILLE HIGH SCHOOL. TURN INTO D226 AT THEMBENI ONE (MJOSTY STOP). DROP OFF RIGHT ONTO THE R102. PROCEED ALONG THE R102 TO STANGER COD. DROP OFF AND LLITO TAXI RANK. PICK UP AND DROP OF PASSENGERS.
12.15	KZPRERC27361	23 - BALLITO TO BALLITO LOCAL (NEW)	
	PICK UP AND DP ONTO MINERVA ENTERING COM LEFT INTO JACK TURN LEFT ONT CONTINUE ALOI BECOMES BASII PASSENGERS A TO SHEFFILED B PASSENGERS A PROCEED TO O HEAD TOWNSHI TOWNSHIP. EXI AND DROP OF F COUNTRY CLUE PASSENGERS. I CHECKERS SHO	ROP OF PASSENGERS. CONTINUE ON BALLITC I ROAD, TURN RIGHT ONTO SANDRA ROAD, PF IPENSATION BEACH ROAD. PROCEED ALONG K POWELL ROAD. PROCEED TO BUS STOP OU IO DOLPHIN CRESENT. CONTINUE ALONG DO NG OCEAN DRIVE TOWARDS CHAKAS ROCK. F L HULETT DRIVE. PICK UP AND DROP OF PASS ENGERS. CONTINUE PASSED SALT ROCK HOT XT CHECKERS SHOPPING CENTRE ON SALT R BEACH. PICK UP AND DROP OF PASSENGERS IT BUS STOP OUTSIDE SASOL GARAGE. PROC IFF RAMP OF N2 TO SHAKAS HEAD BRIDGE, TL IP. TURN LEFT OPPOSITE CMONUT GROVE T SHAKAS HEAD OPPOSITE IMBONINI PARK. T PASSENGERS. PROCEED ON THE R102, TURN B. PICK AND DROP OF PASSENGERS. CONTINU RETURN TO BALLITO TAXI RANK ON THE SAMI DPPING CENTRE, SALT ROCK, CHAKAS ROCK.	E. TURN RIGHT AT ROBOTS ONTO BALLITO DRIVE. PROCEED TOWARDS B.P GARAGE. DRIVE PASS CALTEX GARAGE. PICK UP AND DROP OF PASSENGERS. TURN RIGHT OCEED TOWARDS SPAR. PICK UP AND DROP OF PASSENGERS AT BUS STOP UPON COMPENSATION BEACH ROAD TOWARDS THE BOULEVARD SHOPPING CENTRE. TURN SIDE THE BOULEVARD SHOPPING CENTRE. PICK UP AND DROP OF PASSENGERS. PHIN CRESENT WHICH BECOMES OCEAN DRIVE, PICK UP AND DROP OF PASSENGERS. EL ON HULETT DRIVE WHICH BECOMES SALT ROCK ROAD. PICK UP AND DROP OF PASSENGERS. EL ON HULETT DRIVE WHICH BECOMES SALT ROCK ROAD. PICK UP AND DROP OF SCK ROAD. CONTINUE ALONG HULETT DRIVE TOWARDS SALT ROCK HOTEL. PICK UP AND EL ON HULETT DRIVE WHICH BECOMES SALT ROCK ROAD. PICK UP AND DROP OF SCK ROAD. CONTINUE ON SALT ROCK ROAD TOWARDS SHEFFIELD BEACH. PROCEED CONTINUE TOWARDS TIFFANYS SHOPPING CENTRE. PICK UP AND DROP OF EED TO TURN LEFT ONTO N2 FREEWAY ON RAMP. CONTINUE TOWARDS SHAKAS HEAD. RN RIGHT ONTO MAIN ROAD, CONTINUE ON BRIDGE OVER THE N2 TOWARDS SHAKAS HEAD. JON LEFT ON MAIN ROAD TOWARDS THE R102. TURN LEFT ONTO THE R102. PICK UP LEFT ONTO BALLITO DRIVE. CONTINUE ALONG BALLITO DRIVE. PASS UMHLALI E ALONG BALLITO DRIVE. CONTINUE ALONG BALLITO DRIVE. PASS UMHLALI E ALONG BALLITO DRIVE. CONTINUE ALONG BALLITO DRIVE. PASS UMHLALI E ALONG BALLITO DRIVE. CONTINUE ALONG BALLITO DRIVE. PASS UMHLALI E ALONG BALLITO DRIVE. CONTINUE ALONG BALLITO DRIVE. PASS UMHLALI E ALONG BALLITO DRIVE TO BALLITO BLY PAND DROP OF E ROUTE VIA SHAKAS HEAD, TIFFANYS SHOPPING CENTRE, SHEFFIELD BEACH, BOULEVARD, SPAR, CALTEX AND B.P. PICK UP AND DROP OF PASSENGERS.
12.16	KZPRERC27361	72 - BALLITO TO TINLEY MANOR (NEW)	
	ROAD. TURN LE WHICH BECOME BECOMES SALT UMHLALI POLIC ROAD PROCEEL MANOR. PICK U STANGER. PRO	FT ONTO COMPENSATION BEACH ROAD, PRO ES OCEAN DRIVE. CONTINUE ALONG OCEAN D FOCK ROAD. CONTINUE ALONG SALT ROCK E STATION TOWARDS SHAKASKRAAL, PASS S D TOWARDS TINLEY MANOR PASS PALM LAKE P AND DROP OF PASSENGERS AT TINLEY MAI	. TURN RIGHT AT ROBOT ONTO BALLITO DRIVE. PROCEED TO COMPENSATION BEACH CEED ALONG COMPENSATION BEACH ROAD. TURN LEFT ONTO DOLPHIN CRESENT RIVE WHICH BECOMES HULETT DRIVE. CONTINUE ALONG HULETT DRIVE WHICH COAD TOWARDS UMHLALI. TURN RIGHT ONTO R102 AT UMHLALI ROBOTS. PASS HAKASKRAAL. PICK UP AND DROP OF PASSENGERS. TURN RIGHT ONTO TINLEY MANOR S. PICK UP AND DROP OF PASSENGERS, PASS UNDER N2 BRIDGE TOWARDS TINLEY IOR. RETURN TO THE R102 VIA PALM LAKES. TURN RIGHT ONTO THE R102 TOWARDS OP OF AND PICK UP PASSENGERS. RETURN ON THE SAME ROUTE TO BALLITO TAXI



12.18

transport

Province of KwaZulu-Natal

## GAZETTE LGKZNG39-2020-JAN REGION: ALL

12.17 KZPRERC2736221 - BALLITO TO STANGER

Transport

KZPRERC2736221 - BALLITO TO STANGER FROM BALLITO TAXI RANK, TURN LEFT RIGHT ONTO MOFFAT DRIVE. TURN RIGHT AT ROBOT ONTO BALLITO DRIVE. CONTINUE ALONG BALLITO DRIVE. TURN RIGHT INTO M4 TOWARDS ZIMBALI. PICK UP AND DROP OF PASSENGERS. PROCEED TO ZIMBALI MAIN ENTRANCE ALONG M4. DROP OF AND PICK UP PASSENGERS. TURN AROUND AT ZIMBALI MAIN ENTRANCE. PROCEED TO BUS STOP OPPOSITE ZIMBALI. PICK UP AND DROP OF PASSENGERS, RETURN TO BALLITO VIA M4.TURN RIGHT AT ROBOT ONTO BALLITO DRIVE. DROP OF AND PICK UP PASSENGERS. AT B.P. GARAGE BUS STOP. CONTINUE ON BALLITO VIA M4.TURN RIGHT AT ROBOT ONTO BALLITO DRIVE. DROP OF PASSENGERS. PROCEED TO T.JUNCTION AT THE END OF BALLITO DRIVE. TURN RIGHT ONTO MINERVA ROAD. KEEP LEFT TO JOIN HAWKINS ROAD. TURN RIGHT ONTO SANDRA ROAD. PICK UP AND DROP OF PASSENGERS. PROCEED ALONG SANDRA ROAD TOWARDS SPAR. TURN RIGHT AT SPAR THEN LEFT TO BUS STOP WHEN ENTERING COMPENSATION BEACH ROAD. PICK UP AND DROP OF PASSENGERS. CONTINUE ALONG COMPENSATION BEACH ROAD PASSING BALLITO LIBRARY TOWARDS BOULEVARD SHOPPING CENTRE. TURN LEFT ONTO JACK POWELL ROAD. CONTINUE ALONG JACK POWELL ROAD TOWARDS BUS STOP OPPOSITE BOULEVARD SHOPPING CENTRE. PICK UP AND DROP OF PASSENGERS. TURN LEFT ONTO DOLPHIN CRESENT. CONTINUE ALONG DOLPHIN CRESENT WHICH BECOMES OCEAN DRIVE. PICK UP AND DROP OF PASSENGERS. CONTINUE ALONG OCEAN DRIVE WHICH BECOMES BASIL HULETT DRIVE. PROCEED TOWARDS SALT ROCK HOTEL. PICK UP AND DROP OF PASSENGERS, CONTINUE ALONG BASIL HULLET DRIVE WHICH BECOMES SALT ROCK ROAD. CONTINUE TOWARDS CHECKERS, TURN LEFT INTO CHECKERS. PICK UP AND DROP OF PASSENGERS AT BUS STOP OUTSIDE SASOL GARAGE OPPOSITE THE TIFFANYS SHOPPING CENTRE. PROCEED TOWARDS SHENGERS THEN RETURN TO SALT ROCK ROAD. TURN LEFT ONTO SALT ROCK ROAD AND PROCEED TOWARDS STIFFANYS SHOPPING CENTRE. PICK UP AND DROP OF PASSENGERS AT BUS STOP OUTSIDE SASOL GARAGE OPPOSITE THE TIFFANYS SHOPPING CENTRE. PROCEED TO UMHLALI OWER THE N2. PICK UP AND DROP OF PASSENGERS AT BUS STOP OUTSIDE CINDYS FRESH PRODUCE IN UMHLALI. PROCEED TO

FROM BALLITO TAXI RANK, TURN RIGHT ONTO MOFFAT DRIVE. TURN LEFT AT THE ROBOT ONTO BALLITO DRIVE. CONTINUE ALONG BALLITO DRIVE. TURN LEFT TO JOIN N2. PROCEED ALONG THE N2 TOWARDS UMHLALI. TURN LEFT AT UMHLALI. OFF RAMP. TURN LEFT AT STOP STREET AFTER OFF RAMP. PROCEED TO UMHLALI ROBOTS. TURN RIGHT ONTO THE R102 TOWARDS SHAKASKRAAL. CONTINUE ON THE R102 PASSING MANDENI, GINGINDLOVU AND TURN LEFT ONTO R66. TURN RIGHT ONTO R102 TO MTHUNZINI. PASS EMPANGENI USING THE R102.JOIN THE N2 TO MATUBATUBA. PASS HLUHLUWE AND MKHUZE. TURN RIGHT ONTO P52/1, PASS JOZINI. PROCEED AND TURN RIGHT ONTO P55/2 PROCEED TO OPHONDWENI AND DROP OF PASSENGERS. THEN PROCEED TO JOIN R22. PROCEED UNTIL MANGUZI THEN TURN RIGHT ONTO MANGUZI TAXI RANK. DROP OF PICK UP PASSENGERS. RETURN BACK TO BALLITO ON THE SAME ROUTE. PICK UP AND DROP OF PASSENGERS.

12.19 KZPRERC2736319 - BALLITO TO MELLVILLE (NEW)

FROM BALLITO TAXI RANK, TURN RIGHT ONTO MOFFAT DRIVE. TURN LEFT AT ROBOT ONTO BALLITO DRIVE. CONTINUE ON BALLITO DRIVE. TURN LEFT TO JOIN N2. PROCEED ALONG THE N2 TOWARDS UMHLALI. TURN LEFT AT THE OFF RAMP TO UMHLALI. TURN LEFT AT STOP STREET AFTER OFF RAMP. PROCEED TO UMHLALI ROBOT. TURN RIGHT ONTO THE R102 TOWARDS SHAKASKRAAL. CONTINUE ALONG THE R102.TURN LEFT INTO MELLVILLE UCC INFORMAL TOWNSHIP. (GPS CO-ORDINATES OF TURN OF: -29.374187, 31.254415). DROP OF AND PICK UP PASSENGERS. CONTINUE INSIDE THE MELLVILLE UCC INFORMAL TOWNSHIP. DROP OF AND PICK UP PASSENGERS. RETURN TO THE R102. TURN LEFT ONTO THE R102 TOWARDS STANGER. PROCEED ALONG THE R102 TO STANGER CBD. DROP OF AND PICK UP PASSENGERS. RETURN ON THE SAME ROUTE TO THE BALLITO TAXI RANK. PICK UP AND DROP OF PASSENGERS.

		<b>transport</b> Department: Transport Province of KwaZulu-Natal		GAZETTE LGKZNG39-2020-JAN REGION: ALL
1)	Application Nun	nber: APP0120667	2)	Gazette Number: LGKZNG39-2020-JAN
3)	Applicant: CN M ID NO. 62121009 Association: ES		4)	Applicant Address: P.O. BOX 317 COLENSO KWA-ZULU NATAL 3360
5)	Existing Licence Holder: NOT APPLICABLE       6)       Existing Licence Holder Address:         ID NO. NOT APPLICABLE       NOT APPLICABLE			
7)	Type of applicat	ion: NEW OPERATING LICENCE	8)	Operating Licence Number: NOTAVAILABLE
9)	Vehicle Type: M	INIBUS	10)	1 X 15 (SEATED) + 0 (STANDING)
11)	Region: UTHUK	ELA	,	
12.1	2202EN2202DH10050186 - ESTCOURT TO LADYSMITH			
	COLENSO ALON	FROM APPROVED TAXI RANK IN ESCOURT (ALEXANDRA), LEFT INTO HARDING STREET, INTO R103 (FRERE ROAD), RIGHT TO CHIEVELY AND PASS COLENSO ALONG R103, PASS ROOSBOM, STRAIGHT TO LADYSMITH INTO QUEEN STREET, INTO LYELL STREET, INTO ALFRED STREET INTO TAXI RANK OFFLOADING AND PROCEED INTO ILLING ROADTAXI RANK OFFLOADING, LOADING AND RETURN ALONG FORWARD ROUTE IN REVERSE.		
12.2	2202EN2207XJ10050190 - ESCOURT TO EMPANGENI. FROM APPROVED TAXI RANK IN ESCOURT IN ALEXANDRA STREET, TURN RIGHT INTO HARDING STREET, LEFT INTO ALBERT STREET, TURN RIGHT INTO DRUMMOND ROAD, LEFT INTO R103 AND LEFT INTO R622, PROCEED TOWARD MOOIRIVER, TURN LEFT INTO R74, PASS THROUGH GREYTOWN, BYPASS KRANSKOP, BYPASS SIZABANTU MAPHUMULO, PASSING THROUGH STANGER DIRECT AND TURN LEFT INTO R102, BYPASSING UTHUKELA, MANDINI, GINGINDLOVU AND TURN RIGHT INTO R66, TO EMPANGENI, LEFT INTO TURNER ROAD, INTO EMPANGENI RAIL TAXI RANK, OFFLOADING AND TURN INTO MAIN ROAD (R34), TO OK TAXI RANK, OFFLOADING AND RETURN TO MAIN ROAD, INTO EMPANGENI TAXI RANK ON MAIN ROAD AND RETURN ALONG FORWARD ROUTE IN REVERSE.			
12.3	2202EN2207XJ10050191 - ESTCOURT TO EMPANGENI FROM APPROVED TAXI RANK IN ESCOURT IN ALEXANDRA STREET, TURN RIGHT INTO HARDING STREET, LEFT INTO ALBERT STREET, TURN RIGHT INTO DRUMMOND ROAD, LEFT INTO R103 AND LEFT INTO R622, PROCEED TOWARD MOOIRIVER, TURN LEFT INTO R74, PASS THROUGH GREYTOWN, BYPASS KRANSKOP, BYPASS SIZABANTU MAPHUMULO, PASSING THROUGH STANGER DIRECT AND TURN LEFT INTO R102, BYPASSING UTHUKELA, MANDINI, GINGINDLOVU AND TURN RIGHT INTO R66, TO EMPANGENI, LEFT INTO TURNER ROAD, INTO EMPANGENI RAIL TAXI RANK, OFFLOADING AND TURN INTO MAIN ROAD (R34), TO OK TAXI RANK, OFFLOADING AND RETURN TO MAIN ROAD, INTO EMPANGENI TAXI RANK ON MAIN ROAD AND RETURN ALONG FORWARD ROUTE IN REVERSE.			
12.4	2202EN2209R31	0050192 - ESCOURT TO VRYHEID.		
	THROUGH LADY			F, INTO R74 TO COLENSO, INTO R103, INTO N11 PASSING D R33, TO VRYHEID TAXI RANK DIRECT, OFFLOADING, AND
12.5	2202EY2202DH00050188 - COLENSO TO LADYSMITH FROM APPROVED TAXI RANK IN COLENSO STREET, ST GEORGE STREET, TURN LEFT INTO R103, TURN RIGHT TO PIETER'S ROAD, AND PROCEED INTO LADYSMITH, TURN LEFT IN HELPMEKAAR ROAD, AND TURN LEFT INTO NEWCASTLE ROAD, INTO LYELL STREET INTO THE APPROVED TAXI RANK IN LYELL STREET, LADYSMITH OFFLOADING AND RETURN ALONG THE FORWARD ROUTE IN REVERSE.			

		<b>transport</b> Department: Transport Province of KwaZulu-Natal		GAZETTE LGKZNG39-2020-JAN REGION: ALL
		the second decision of the second		
3)	Applicant: M GC ID NO. 83100350		2) 4)	Gazette Number: LGKZNG39-2020-JAN Applicant Address: P.O. BOX 385 SHAKASKRAAL 4430
	Existing Licenc ID NO. NOT APF	• Holder: NOT APPLICABLE PLICABLE	6)	Existing Licence Holder Address: NOT APPLICABLE
7)	Type of applicat	ion: NEW OPERATING LICENCE	8)	Operating Licence Number: NOTAVAILABLE
1	Vehicle Type: M		0) 10)	1 X 13 (SEATED) + 0 (STANDING)
	Region: ILEMBE		,	
12.1	FROM BALLITO OCEAN DRIVE, S TOWNSHIP,GLE	SHEFFIELD DRIVE, MR474, N2 TO SHAKA'S HEAD, R102, UN	/HLALI VILLA	LIITO DRIVE, COMPENSATION BEACH ROAD, DOLPHIN CRESCENT, GE,R102 TO SHAKA KRAAL, NKOBONGO ? TO STANGER TOWN CENTRE AND RETURN ALONG SAME ROUTE
12.2	FROM BALLITO	)047564 - BALLITO TO DRIEFONTEIN BUSINESS PARK TAXI RANK, PICK UP,SHAKASKRAAL TA D BALLITO BUSINESS PARK TAXI RANK.	XI RANK TO	DRIEFONTEIN (DROP OFF AND PICK UP) AND RETURN ALONG
12.3	2206LS2206LS00 FROM BALLITO	0047565 - BALLITO TO GLENDALE	IG N2, SHAKA P & DROPPIN	ASHEAD, UMHLALI, BHIDAKHONA PRIMARY, GLENDALE SAPS AND G OFF ALONG THE ROAD.
12.4		36 - BALLITO TO SHAKASKRAAL (SHAYAMOYA).		
	LEFT TO JOIN N RIGHT ONTO TH SHAKASKRAAL PASSENGERS. FROM SHAYAM	2, PROCEED ALONG THE N2 TOWARDS UMHLALI, TURN IE R102 TOWARDS SHAKASKRAAL. DROP OFF AND PICI POST OFFICE. PROCEED ALONG THE R102 FROM SHAK PROCEED INTO SHAYAMOYA TOWNSHIP. DROP AND P	LEFT AT THE K UP PASSEN (ASKRAAL TO ICK UP PASS STANGER. 1	TS ONTO BALLITO DRIVE, CONTINUE ALONG BALLITO DRIVE, TURN E STOP STREET AFTER OFF-RAMP, PROCEED TO UMHLALI, TURN IGERS AT SHAKASKRAAL RANKING FACILITY OPPOSITE ) TURN LEFT ONTO CEMETRY LANE. DROP OFF AND PICK UP ENGERS INSIDE SHAYAMOYA TOWNSHIP RETURN TO THE R102 PROCEED ALONG THE R102 TO STANGER CBD. DROP OFF AND KING AND DROPPING OF PASSENGERS.
12.5	KZPRERC27355	35 - BALLITO TO PORT ST JOHNS		
	ON N2 TOWARD BEACH, HIBBER MKAMBATI, NDE	S TONGAAT TOLL. PROCEED THROUGH TOLL TOWARD DENE, PORT SHEPSTONE, MARGATE, SOUTHBROOM, P	S SOUTH CO	S ONTO BALLITO DRIVE CONTINUE ON BALLITO DRIVE TURN LEFT JAST, PASSING AMANZIMTOTI, UMKOMAAS, PARK RYNIE, IFAFA D, BIZANA, NDELA, FLAGSTAFF, HOLY CROSS MISSION, AND UMTHATHA. DROP OFF AND PICK UP RETURN TO BALLITO
12.6	KZPRERC27355	34 - BALLITO TO ETETE (KHALAFUKWE).		
	FROM BALLITO TAXI RANK TURN RIGHT ONTO MOFFAT DRIVE TURN LEFT AT ROBOT ONTO BALLITO DRIVE, CONTINUE ON BALLITO DRIVE, TURN LEFT TO JOIN N2. PROCEED ALONG TE N2 TOWARDS UMHLALI TURN LEFT AT STOP STREET AFTER OFF-RAMP PROCEED TO UMHLALI ROBOTS. TURN RIGHT ONTO R102 TOWARDS SHAKASKRAAL CONTINUE ALONG THE R102 TURN RIGHT OFF THE R102 INTO KHALAFUKER TOWNSHIP (GPS CO- ORDINATES OFF TURN OFF – 29.420038, 31.238260.) DROP OFF AND PICK UP PASSENGERS IN KHALAFUKWE TOWNSHIP, THEN RETURN TO THE R102 TURN RIGHT ONTO THE R102 PROCEED ALONG THE R102 TURN RIGHT ONTO THE R102 PROCEED ALONG THE R102 TO THE R102 PROCEED ALONG THE R102 TO THE R102 PROCEED ALONG THE R102 TO THE R102 PROCEED ALONG THE R102 PROCEED. DROP OFF AND PICK UP PASSENGERS. RETURN ON THE SAME ROUTE TO BALLITO TAXI RANK. PICKUP AND DROP OFF PASSENGERS.			
12.7	KZPRERC27356	33 - BALLITO TO PIETERMARITZBURG.		
	TURN RIGHT ON ALONG THE N3.	ITO N2 TOWARDS TONGAAT TOLL PLAZA. PROCEED AL PASS PINETOWN AND HLLCREST CONTINUING TOWAR O PIETERMARITZBURG CBD. DROP OFF AND PICK UP I	ONG THE N2	ROBOT ONTO BALLITO DRIVE CONTINUE ALONG BALLITO DRIVE, TAKE N3 PIETERMARITZBURG OFF RAMP FROM N2 CONTINUE IARITZBURG. TAKE PIETERMARITZBURG CBD OFF RAMP FROM S. RETURN TO BALLITO ON THE SAME ROUTE. DROP OFF AND
12.8	KZPRERC27356	32 - BALLITO TO GREYTOWN.		
	TURN RIGHT ON UMHLALI ROBO PROCEED ALON	ITO N2 TOWARDS UMHLALI. TURN LEFT AT UMHLALI OF TS. TURN RIGHT ONTO THE R102 TOWARDS SHAKASKF	F RAMP. TU RAAL. CONTI	ROBOT ONTO BALLITO DRIVE CONTINUE ALONG BALLITO DRIVE, RN LEFT AT STOP STREET AFTER OFF RAMP. PROCEED TO NUE ALONG R102 TO STANGER. TURN LEFT ONTO R74. IGERS. RETURN TO BALLITO TAXI RANK ON THE SAME ROUTE.
12.9	KZPRERC27357	31 - BALLITO TO SHEFFIELD (NEW).		
	BEACH ROAD. T CRESCENT WHI WHICH BECOME RIGHT ONTO R1 THE SAME ROU	URN LEFT ONTO COMPENSATION BEACH ROAD, CONTI CH BECOMES OCEAN DRIVE. CONTINUE ALONG OCEAI IS SALT ROCK ROAD. PROCEED TO SHEFFIELD BEACH. 02 TOWARDS SHAKASKRAAL. PROCEED ALONG THE R TE TO BALLITO. PICK AND DROP OFF PASSENGERS.	NUE ALONG N DRIVE WHI PICK AND DI	E ROBOT ONTO BALLITO DRIVE. PROCEED TOCOMPENSATION COMPENSATION BEACH ROAD, TURN LEFT ONTO DOLPHIN CH BECOMES HULETT DRIVE. CONTINUE ALONG HULLET DRIVE ROP OFF PASSENGERS. PROCEED TO UMHLALI ROBOTS. TURN IGER. DROP OFF AND PICK UP PASSENGERS AND RETURN ON
12.10	KZPRERC27357	30 - BALLITO TO GROUTVILLE/MALENDE (NEW).		
	TURN LEFT TO AFTER THE OFF LEFT OPPOSITE CONTINUE TO M LEFT ONTO THE	IOIN N2. PROCEED ALONG N2 TOWARDS UMHLALI. TUR RAMP. PROCEED TO UMHLALI ROBOT TURN RIGHT ON GROUTVILLE HIGH SCHOOL (GPS CO-ORDINATES OF T IALENDE. DROP OFF AND PICK UP PASSENGERS. EXIT	RN LEFT AT 1 TO THE R102 URN OF : -29 THROUGH N 2 TO STANGE	OBOTS ONTO BALLITO DRIVE. CONTINUE ON BALLITO DRIVE. THE OFF RAMP TO UMHLALI. TURN LEFT AT THE STOP STREET 2 TOWARDS SHAKASKRAAL. CONTINUE ALONG THE R102. TURN 9.397796,31.251870). DROP OFF AND PICK UP PASSENGERS. JOKUKHANYA LUTHULI STREET. RETURN TO THE R102. TURN ER CBD. DROP OFF AND PICK UP PASSENGERS. RETURN ON THE

1	24	transport	0475775
2 ME		transport	GAZETTE
Sh		Department: Transport	LGKZNG39-2020-JAN
	SERVICE	Province of KwaZulu-Nata	I REGION: ALL
12.11	KZPRERC273582	29 - BALLITO TO WATERLOO/ VERULA	M
	ROBOTS ONTO M27 TOWARDS	M4. PROCEED ON M4 TOWARDS UMD	T DRIVE. TURN RIGHT ONTO BALLITO DRIVE. CONTINUE ALONG BALLITO DRIVE. TURN RIGHT AT LOTI. TAKE LEFT OFF RAMP. TURN RIGHT AFTER THE OFF RAMP ONTO M27. PROCEED ALONG ASSENGERS. PROCEED TO VERULAM CBD. DROP OF AND PICK UP PASSENGERS. RETURN TO IND DROP OFF PASSENGERS.
12.12	KZPRERC27358	78 - BALLITO TO DARNALL.	
	LEFT TO JOIN N PROCEED TO UI LEFT ONTO D15 SUGAR MILL. DF	2. PROCEED ALONG THE N2 TOWARD MHLALI ROBOTS. TURN RIGHT ONTO 9 CROSS RAILWAY BRIDGE. PICK UP A	AT DRIVE, TURN LEFT AT ROBOT ONTO BALLITO DRIVE, CONTINUE ALONG BALLITO DRIVE, TURN IS UMHLALI. TURN LEFT AT UMHLALI OFF RAMP.TURN LEFT AT STOP STREET AFTER OFF RAMP. THE R102 TOWARDS SHAKASKRAAL. PROCEED ALONG THE R102 PASSING STANGER. TURN AND DROP OFF PASSENGERS. PROCEED TO TURN RIGHT. CROSS BRIDGE TOWARDS HULLET RETURN TO THE R102 VIA SAME ROUTE. RETURN TO BALLITO TAXI RANK ON THE SAME ROUTE.
12.13	KZPRERC273592	27 - BALLITO TO ETETE (BALCOMB) (N	EW)
	TURN LEFT TO J OFF RAMP. PRO ETETE BALCOM BALCOMB TOWN	IOIN N2. PROCEED ALONG N2 TOWAR ICEED TO UMHLALI ROBOT. TURN RIG B TOWNSHIP (GPS CO-ORDINATES OI ISHIP. DROP OF AND PICK UP PASSE	AT DRIVE. TURN LEFT AT ROBOTS ONTO BALLITO DRIVE. CONTINUE ALONG BALLITO DRIVE. IDS UMHLALI, TURN LEFT AT OFF RAMP TO UMHLALI. TURN LEFT AT THE STOP STREET AFTER SHT ONTO R102 TOWARDS SHAKASKRAAL. CONTINUE ALONG THE R102 THEN TURN LEFT IN F TURN OF: -29.411950, 31.244279). DROP OF AND PICK UP PASSENGERS. PROCEED INTO ETETE NGERS AND RETURN TO THE R102. TURN LEFT ONTO THE R102. PROCEED ALONG THE R102 TO S. RETURN ALONG THE SAME ROUTE TO BALLITO TAXI RANK. PICK UP AND DROP OFF
12.14	KZPRERC27359	76 - BALLITO TO DORINGKOP.	
	LEFT TO JOIN N PROCEED TO UI GLEDOWMILL R	2. PROCEED ALONG THE N2 TOWARD MHLALI ROBOTS. TURN RIGHT ONTO OAD, TURN RIGHT ONTO KING SHAKA	AT DRIVE. TURN LEFT AT ROBOT ONTO BALLITO DRIVE. CONTINUE ALONG BALLITO DRIVE. TURN IS UMHLALI. TURN LEFT AT UMHLALI OFF RAMP. TURN LEFT AT STOP STREET AFTER OFF RAMP. THE R102 TOWARDS SHAKASKRAAL. PROCEED ALONG THE R102 TO STANGER. PROCEED ROAD PROCEED ALONG DOESBURGH ROAD. TURN LEFT TO P10 PASS SHAKAMBULA, (OP. DROP OF AND PICK UP PASSENGERS. RETURN TO BALLITO TAXI RANK ON THE SAME
12.15	KZPRERC273602	25 - BALLITO TO THEMBENI TWO (NEV	V)
	LEFT TO JOIN N TOWARDS D226 AND DROP OF P	2. PROCEED ALONG THE N2 TOWARD . TURN LEFT ONTO THE D226. DROP O ASSENGERS. EXIT THEMBENI TWO O ANGER CBD. DROP OF AND PICK UP	AT DRIVE. TURN LEFT AT ROBOT ONTO BALLITO DRIVE. CONTINUE ALONG BALLITO DRIVE. TURN IS UMVOTI TOLL PLAZA. PASS THROUGH UMVOTI TOLL PLAZA AND KEEP LEFT. TAKE OFF RAMP OF AND PICK UP PASSENGERS. TURN RIGHT AT PALM LAND B&B TO THEMBENI TWO. PICK UP N THE D226. PROCEED TOWARDS THE R102. TURN RIGHT ONTO THE R102. PROCEED ALONG PASSENGERS. RETURN ON THE SAME ROUTE TO THE BALLITO TAXI RANK. PICK UP AND DROP
12.16	KZPRERC27360	74 - BALLITO TO THEMBENI ONE (NEW	)
	TURN LEFT TO J OFF RAMP. PRO SHAKASKRAAL J AND PICK UP PA	IOIN N2. PROCEED ALONG THE N2 TO ICEED TO UMHLALI ROBOTS. TURN RI AND ETETE. TURN RIGHT JUST AFTER ISSENGERS AND RETURN TO THE R1	AT DRIVE. TURN LEFT AT ROBOTS ONTO BALLITO DRIVE. CONTINUE ALONG BALLITO DRIVE. WARDS UMHLALI. TURN LEFT AT OFF RAMP TO UMHLALI.TURN LEFT AT STOP STREET AFTER IGHT ONTO THE R102 TOWARDS SHAKASKRAAL. CONTINUE ALONG THE R102 PASSING & GROUTVILLE HIGH SCHOOL. TURN INTO D226 AT THEMBENI ONE (MJOSTY STOP). DROP OFF 02. TURN RIGHT ONTO THE R102. PROCEED ALONG THE R102 TO STANGER COD. DROP OFF AND TE TO BALLITO TAXI RANK. PICK UP AND DROP OF PASSENGERS.
12.17	KZPRERC273612	23 - BALLITO TO BALLITO LOCAL (NEW	/)
	PICK UP AND DP ONTO MINERVA ENTERING COM LEFT INTO JACK TURN LEFT ONT CONTINUE ALOI BECOMES BASII PASSENGERS A TO SHEFFILED E PASSENGERS A PROCEED TO O HEAD TOWNSHIP. EXI AND DROP OF P COUNTRY CLUB PASSENGERS. F CHECKERS SHO	ROP OF PASSENGERS. CONTINUE ON ROAD, TURN RIGHT ONTO SANDRA F PENSATION BEACH ROAD. PROCEED FOWELL ROAD. PROCEED TO BUS S O DOLPHIN CRESENT. CONTINUE AL KG OCEAN DRIVE TOWARDS CHAKAS HULETT DRIVE. PICK UP AND DROP ENGERS. CONTINUE PASSED SALT RC T CHECKERS SHOPPING CENTRE ON SEACH. PICK UP AND DROP OF PASSE T BUS STOP OUTSIDE SASOL GARAG FF RAMP OF N2 TO SHAKAS HEAD BR P. TURN LEFT OPPOSITE IMBONINI ASSENGERS. PROCEED ON THE R10. I. PICK AND DROP OF PASSENGERS. I. PICK AND DROP OF PASSENGERS.	AT DRIVE. TURN RIGHT AT ROBOTS ONTO BALLITO DRIVE. PROCEED TOWARDS B.P GARAGE. BALLITO DRIVE PASS CALTEX GARAGE. PICK UP AND DROP OF PASSENGERS. TURN RIGHT ROAD, PROCEED TOWARDS SPAR. PICK UP AND DROP OF PASSENGERS AT BUS STOP UPON ALONG COMPENSATION BEACH ROAD TOWARDS THE BOULEVARD SHOPPING CENTRE. TURN TOP OUTSIDE THE BOULEVARD SHOPPING CENTRE. PICK UP AND DROP OF PASSENGERS. DNG DOLPHIN CRESENT WHICH BECOMES OCEAN DRIVE, PICK UP AND DROP OF PASSENGERS. ONG DOLPHIN CRESENT WHICH BECOMES OCEAN DRIVE, PICK UP AND DROP OF PASSENGERS. COCK. PICK UP AND DROP OF PASSENGERS. CONTINUE ALONG OCEAN DRIVE WHICH OF PASSENGERS. CONTINUE ALONG HULETT DRIVE TOWARDS SALT ROCK HOTEL. PICK UP AND DCK HOTEL ON HULETT DRIVE WHICH BECOMES SALT ROCK ROAD. PICK UP AND DROP OF SALT ROCK ROAD. CONTINUE ON SALT ROCK ROAD TOWARDS SHEFFIELD BEACH. PROCEED ENGERS. CONTINUE TO YAFREEWAY ON RAMP. CONTINUE TOWARDS SHAKAS HEAD. IDGE, TURN RIGHT ONTO MAIN ROAD, CONTINUE ON BRIDGE OVER THE N2 TOWARDS SHAKAS PARK. TURN RIGHT ONTO MAIN ROAD, CONTINUE ON BRIDGE OVER THE N2 TOWARDS SHAKAS PARK. TURN LEFT ONTO BALLITO DRIVE. AND DROP OF PASSENGERS INSIDE SHAKAS HEAD PARK. TURN LEFT ONTO BALLITO DRIVE. CONTINUE ALONG BALLITO DRIVE. PASS UMHLALI CONTINUE ALONG BALLITO DRIVE TO CONTINUE ALONG BALLITO DRIVE. PASS UMHLALI CONTINUE ALONG BALLITO DRIVE TO MAIN ROAD TOWARDS THE R102. TURN LEFT ONTO THE R102. PICK UP AND DROP OF HE SAME ROUTE VIA SHAKAS HEAD, TIFFANYS SHOPPING CENTRE, SHEFFIELD BEACH, S ROCK, BOULEVARD, SPAR, CALTEX AND B.P. PICK UP AND DROP OF SAME ROUTE VIA SHAKAS HEAD, TIFFANYS SHOPPING CENTRE, SHEFFIELD BEACH, S ROCK, BOULEVARD, SPAR, CALTEX AND B.P. PICK UP AND DROP OF SAME ROUTE VIA SHAKAS HEAD, TIFFANYS SHOPPING CENTRE, SHEFFIELD BEACH, S ROCK, BOULEVARD, SPAR, CALTEX AND B.P. PICK UP AND DROP OF PASSENGERS.
12.18	KZPRERC27361	72 - BALLITO TO TINLEY MANOR (NEW	)
	ROAD. TURN LE WHICH BECOME BECOMES SALT UMHLALI POLICI ROAD PROCEEL MANOR. PICK UI STANGER. PROC	FT ONTO COMPENSATION BEACH RO IS OCEAN DRIVE. CONTINUE ALONG ( ROCK ROAD. CONTINUE ALONG SAL E STATION TOWARDS SHAKASKRAAL D TOWARDS TINLEY MANOR PASS PAI P AND DROP OF PASSENGERS AT TIN	AT DRIVE. TURN RIGHT AT ROBOT ONTO BALLITO DRIVE. PROCEED TO COMPENSATION BEACH AD. PROCEED ALONG COMPENSATION BEACH ROAD. TURN LEFT ONTO DOLPHIN CRESENT OCEAN DRIVE WHICH BECOMES HULETT DRIVE. CONTINUE ALONG HULETT DRIVE WHICH T ROCK ROAD TOWARDS UMHLALI. TURN RIGHT ONTO R102 AT UMHLALI ROBOTS. PASS . PASS SHAKASKRAAL. PICK UP AND DROP OF PASSENGERS. TURN RIGHT ONTO TINLEY MANOR LM LAKES. PICK UP AND DROP OF PASSENGERS, PASS UNDER N2 BRIDGE TOWARDS TINLEY LEY MANOR. RETURN TO THE R102 VIA PALM LAKES. TURN RIGHT ONTO THE R102 TOWARDS CBD. DROP OF AND PICK UP PASSENGERS. RETURN ON THE SAME ROUTE TO BALLITO TAXI



12.20

## transport Department:

Transport Province of KwaZulu-Natal

## GAZETTE LGKZNG39-2020-JAN **REGION: ALL**

KZPRERC2736221 - BALLITO TO STANGER 12.19

KZPRERC2736221 - BALLITO TO STANGER FROM BALLITO TAXI RANK, TURN LEFT RIGHT ONTO MOFFAT DRIVE. TURN RIGHT AT ROBOT ONTO BALLITO DRIVE. CONTINUE ALONG BALLITO DRIVE. TURN RIGHT INTO M4 TOWARDS ZIMBALI. PICK UP AND DROP OF PASSENGERS. PROCEED TO ZIMBALI MAIN ENTRANCE ALONG M4. DROP OF AND PICK UP PASSENGERS. TURN AROUND AT ZIMBALI MAIN ENTRANCE. PROCEED TO BUS STOP OPPOSITE ZIMBALI. PICK UP AND DROP OF PASSENGERS, RETURN TO BALLITO VIA M4.TURN RIGHT AT ROBOT ONTO BALLITO DRIVE. DROP OF AND PICK UP PASSENGERS. AT B.P. GARAGE BUS STOP. CONTINUE ON BALLITO VIA M4.TURN RIGHT AT ROBOT ONTO BALLITO DRIVE. DROP OF PASSENGERS. PROCEED TO T.JUNCTION AT THE END OF BALLITO DRIVE. TURN RIGHT ONTO MINERVA ROAD. KEEP LEFT TO JOIN HAWKINS ROAD. TURN RIGHT ONTO SANDRA ROAD. PICK UP AND DROP OF PASSENGERS. PROCEED ALONG SANDRA ROAD TOWARDS SPAR. TURN RIGHT AT SPAR THEN LEFT TO BUS STOP WHEN ENTERING COMPENSATION BEACH ROAD. PICK UP AND DROP OF PASSENGERS. CONTINUE ALONG COMPENSATION BEACH ROAD PASSING BALLITO LIBRARY TOWARDS BOULEVARD SHOPPING CENTRE. TURN LEFT ONTO JACK POWELL ROAD. CONTINUE ALONG JACK POWELL ROAD TOWARDS BUS STOP OPPOSITE BOULEVARD SHOPPING CENTRE. PICK UP AND DROP OF PASSENGERS. TURN LEFT ONTO DOLPHIN CRESENT. CONTINUE ALONG DOLPHIN CRESENT WHICH BECOMES OCEAN DRIVE. PICK UP AND DROP OF PASSENGERS. CONTINUE ALONG OCEAN DRIVE WHICH BECOMES BASIL HULETT DRIVE. PROCEED TOWARDS SALT ROCK HOTEL. PICK UP AND DROP OF PASSENGERS, CONTINUE ALONG BASIL HULLET DRIVE WHICH BECOMES SALT ROCK ROAD. CONTINUE TOWARDS CHECKERS, TURN LEFT INTO CHECKERS. PICK UP AND DROP OF PASSENGERS AT BUS STOP OUTSIDE SASOL GARAGE OPPOSITE THE TIFFANYS SHOPPING CENTRE. PROCEED TOWARDS SHENGERS THEN RETURN TO SALT ROCK ROAD. TURN LEFT ONTO SALT ROCK ROAD AND PROCEED TOWARDS STIFFANYS SHOPPING CENTRE. PICK UP AND DROP OF PASSENGERS AT BUS STOP OUTSIDE SASOL GARAGE OPPOSITE THE TIFFANYS SHOPPING CENTRE. PROCEED TO UMHLALI OWER THE N2. PICK UP AND DROP OF PASSENGERS AT BUS STOP OUTSIDE CINDYS FRESH PRODUCE IN UMHLALI. PROCEED TO KZPRERC2736270 - BALLITO TO MANGUZI

FROM BALLITO TAXI RANK, TURN RIGHT ONTO MOFFAT DRIVE. TURN LEFT AT THE ROBOT ONTO BALLITO DRIVE. CONTINUE ALONG BALLITO DRIVE. TURN LEFT TO JOIN N2. PROCEED ALONG THE N2 TOWARDS UMHLALI. TURN LEFT AT UMHLALI. OFF RAMP. TURN LEFT AT STOP STREET AFTER OFF RAMP. PROCEED TO UMHLALI ROBOTS. TURN RIGHT ONTO THE R102 TOWARDS SHAKASKRAAL. CONTINUE ON THE R102 PASSING MANDENI, GINGINDLOVU AND TURN LEFT ONTO R66. TURN RIGHT ONTO THE R102 TO MTHUNZINI. PASS EMPANGENI USING THE R102.JOIN THE N2 TO MATUBATUBA. PASS HLUHLUWE AND MKHUZE. TURN RIGHT ONTO P52/1, PASS JOZINI. PROCEED AND TURN RIGHT ONTO P55/2 PROCEED TO OPHONDWENI AND DROP OF PASSENGERS. THEN PROCEED TO JOIN R22. PROCEED UNTIL MANGUZI THEN TURN RIGHT ONTO MANGUZI TAXI RANK. DROP OF PICK UP PASSENGERS. RETURN BACK TO BALLITO ON THE SAME ROUTE. PICK UP AND DROP OF PASSENGERS.

12.21 KZPRERC2736319 - BALLITO TO MELLVILLE (NEW)

> FROM BALLITO TAXI RANK, TURN RIGHT ONTO MOFFAT DRIVE. TURN LEFT AT ROBOT ONTO BALLITO DRIVE. CONTINUE ON BALLITO DRIVE. TURN LEFT TO JOIN N2. PROCEED ALONG THE N10 MOFFAT DRIVE. TORN LEFT AT TROBOT ONTO BALLITO DRIVE. CONTINUE ON BALLITO DRIVE. TORN LEFT AT JOIN N2. PROCEED ALONG THE N2 TOWARDS UMHLALI. TURN LEFT AT THE OFF RAMP TO UMHLALI. TURN LEFT AT STOP STREET AFTER OFF RAMP. PROCEED TO UMHLALI ROBOT. TURN RIGHT ONTO THE R102 TOWARDS SHAKASKRAAL. CONTINUE ALONG THE R102.TURN LEFT AT THE MELLVILLE UCC INFORMAL TOWNSHIP. (GPS CO-ORDINATES OF TURN OF: -29.374187, 31.254415). DROP OF AND PICK UP PASSENGERS. CONTINUE INSIDE THE MELLVILLE UCC INFORMAL TOWNSHIP. DROP OF AND PICK UP PASSENGERS. RETURN TO THE R102. TURN LEFT AT THE TOWARDS STANGER. PROCEED ALONG THE R102 TO STANGER CBD. DROP OF AND PICK UP PASSENGERS. RETURN ON THE SAME ROUTE TO THE BALLITO TAXI RANK. PICK UP AND DROP OF PASSENGERS

		transport		CAZETTE
2		Department:		GAZETTE
1		Transport		LGKZNG39-2020-JAN
-	SALISTIMUE SALIE	Province of KwaZulu-Natal		REGION: ALL
1)	Application Nur	nber: APP0120669	2)	Gazette Number: LGKZNG39-2020-JAN
3)	Applicant: M GC ID NO. 83100350		4)	Applicant Address: P.O. BOX 385
		DLPHIN COAST TAXI OWNERS ASSOCIATION		SHAKASKRAAL
5)	Existing Licence	e Holder: NOT APPLICABLE	6)	4430 Existing Licence Holder Address:
0,	ID NO. NOT APP		0)	NOT APPLICABLE
7)			8)	Operating Licence Number: NOTAVAILABLE
9) 11)	Vehicle Type: M Region: ILEMBE		10)	1 X 15 (SEATED) + 0 (STANDING)
11)		- 0047564 - BALLITO TO DRIEFONTEIN		
			TAXI RANK TO	DRIEFONTEIN (DROP OFF AND PICK UP) AND RETURN ALONG
	SAME ROUTE TO	O BALLITO BUSINESS PARK TAXI RANK.		
12.2	FROM BALLITO RETURN ALONG	SAME ROUTE TO BALLITO BUSINESS PARK PICKING	NG N2, SHAK UP & DROPPIN	ASHEAD, UMHLALI, BHIDAKHONA PRIMARY, GLENDALE SAPS AND IG OFF ALONG THE ROAD.
12.3	KZPRERC27354	86 - BALLITO TO SHAKASKRAAL (SHAYAMOYA).		
	LEFT TO JOIN N	2, PROCEED ALONG THE N2 TOWARDS UMHLALI, TUR	N LEFT AT TH	TS ONTO BALLITO DRIVE, CONTINUE ALONG BALLITO DRIVE, TURN E STOP STREET AFTER OFF-RAMP, PROCEED TO UMHLALI, TURN
				NGERS AT SHAKASKRAAL RANKING FACILITY OPPOSITE D TURN LEFT ONTO CEMETRY LANE. DROP OFF AND PICK UP
	PASSENGERS.	PROCEED INTO SHAYAMOYA TOWNSHIP. DROP AND	PICK UP PASS	ENGERS INSIDE SHAYAMOYA TOWNSHIP RETURN TO THE R102 PROCEED ALONG THE R102 TO STANGER CBD. DROP OFF AND
	PICK UP PASSE	NGERS. RETURN TO BALLITO TAXI RANK ON THE SAM		
12.4				
	ON N2 TOWARD	S TONGAAT TOLL. PROCEED THROUGH TOLL TOWAR	RDS SOUTH CO	S ONTO BALLITO DRIVE CONTINUE ON BALLITO DRIVE TURN LEFT DAST, PASSING AMANZIMTOTI, UMKOMAAS, PARK RYNIE, IFAFA
	MKAMBATI, NDE	ENGANE, LUSIKISIKI, TILONGO, PORT ST JOHNS, LIBOD		RD, BIZANA, NDELA, FLAGSTAFF, HOLY CROSS MISSION, AND UMTHATHA. DROP OFF AND PICK UP RETURN TO BALLITO
12.5		THE SAME ROUTE. PICK UP AND DROP OFF 84 - BALLITO TO ETETE (KHALAFUKWE).		
			EFT AT ROBO	T ONTO BALLITO DRIVE, CONTINUE ON BALLITO DRIVE, TURN
	LEFT TO JOIN N	2. PROCEED ALONG TE N2 TOWARDS UMHLALI TURN	LEFT AT STO	P STREET AFTER OFF-RAMP PROCEED TO UMHLALI ROBOTS. RN RIGHT OFF THE R102 INTO KHALAFUKER TOWNSHIP (GPS CO-
	ORDINATES OF	F TURN OFF – 29.420038, 31.238260.) DROP OFF AND P	ICK UP PASSE	NGERS IN KHALAFUKWE TOWNSHIP, THEN RETURN TO THE R102 OFF AND PICK UP PASSENGERS. RETURN ON THE SAME ROUTE
12.6	TO BALLITO TAX	KI RANK. PICKUP AND DROP OFF PASSENGERS.		
12.6		33 - BALLITO TO PIETERMARITZBURG.		
	TURN RIGHT ON	TO N2 TOWARDS TONGAAT TOLL PLAZA. PROCEED A	ALONG THE N2	ROBOT ONTO BALLITO DRIVE CONTINUE ALONG BALLITO DRIVE, 2. TAKE N3 PIETERMARITZBURG OFF RAMP FROM N2 CONTINUE
	N3. PROCEED 1	TO PIETERMARITZBURG CBD. DROP OFF AND PICK UF		IARITZBURG. TAKE PIETERMARITZBURG CBD OFF RAMP FROM S. RETURN TO BALLITO ON THE SAME ROUTE. DROP OFF AND
12.7	PICK UP PASSE KZPRERC27356	82 - BALLITO TO GREYTOWN.		
	FROM BALLITO	TAXI RANK, TURN RIGHT ONTO MOFFAT DRIVE. TURN	LEFT AT THE	ROBOT ONTO BALLITO DRIVE CONTINUE ALONG BALLITO DRIVE,
	TURN RIGHT ON UMHLALI ROBO	ITO N2 TOWARDS UMHLALI. TURN LEFT AT UMHLALI ( TS. TURN RIGHT ONTO THE R102 TOWARDS SHAKASH	off Ramp. Tl Kraal. Cont	JRN LEFT AT STOP STREET AFTER OFF RAMP. PROCEED TO INUE ALONG R102 TO STANGER. TURN LEFT ONTO R74.
		NG R74 TO GREYTOWN TAXI RANK. DROP OFF AND PI PICK UP PASSENGERS.	CK UP PASSEI	NGERS. RETURN TO BALLITO TAXI RANK ON THE SAME ROUTE.
12.8	KZPRERC27357	31 - BALLITO TO SHEFFIELD (NEW).		
				E ROBOT ONTO BALLITO DRIVE. PROCEED TOCOMPENSATION COMPENSATION BEACH ROAD, TURN LEFT ONTO DOLPHIN
	CRESCENT WHI	CH BECOMES OCEAN DRIVE. CONTINUE ALONG OCE	AN DRIVE WHI	CH BECOMES HULETT DRIVE. CONTINUE ALONG HULLET DRIVE
	RIGHT ONTO R1			ROP OFF PASSENGERS. PROCEED TO UMHLALI ROBOTS. TURN IGER. DROP OFF AND PICK UP PASSENGERS AND RETURN ON
12.9		80 - BALLITO TO GROUTVILLE/MALENDE (NEW).		
				OBOTS ONTO BALLITO DRIVE. CONTINUE ON BALLITO DRIVE.
	AFTER THE OFF	RAMP. PROCEED TO UMHLALI ROBOT TURN RIGHT O	NTO THE R10	THE OFF RAMP TO UMHLALI. TURN LEFT AT THE STOP STREET 2 TOWARDS SHAKASKRAAL. CONTINUE ALONG THE R102. TURN
	CONTINUE TO M	ALENDE. DROP OFF AND PICK UP PASSENGERS. EX	IT THROUGH I	9.397796,31.251870). DROP OFF AND PICK UP PASSENGERS. NOKUKHANYA LUTHULI STREET. RETURN TO THE R102. TURN
		E R102 TOWARDS STANGER. PROCEED ALONG THE R1 O THE BALLITO TAXI RANK. PICK UP AND DROP OFF P		ER CBD. DROP OFF AND PICK UP PASSENGERS. RETURN ON THE
12.10		29 - BALLITO TO WATERLOO/ VERULAM	-	
				ALLITO DRIVE. CONTINUE ALONG BALLITO DRIVE. TURN RIGHT AT
	M27 TOWARDS	WATERLOO. DROP OF AND PICK UP PASSENGERS. PR	ROCEED TO VE	URN RIGHT AFTER THE OFF RAMP ONTO M27. PROCEED ALONG RULAM CBD. DROP OF AND PICK UP PASSENGERS. RETURN TO
	BALLITO TAXI R	ANK ON THE SAME ROUTE. PICK UP AND DROP OFF P.	ASSENGERS.	

No. 2163 183

		transport	GAZETTE	
2315		Department:		
K		Transport	LGKZNG39-2020-JAN	
	ASSAULTE SAUTE	Province of KwaZulu-Nata	al REGION: ALL	
12.11	KZPRERC27358	78 - BALLITO TO DARNALL.		1
			AT DRIVE. TURN LEFT AT ROBOT ONTO BALLITO DRIVE. CONTINUE ALONG BALLIT	O DRIVE, TURN
	LEFT TO JOIN N PROCEED TO U LEFT ONTO D15 SUGAR MILL. DF	2. PROCEED ALONG THE N2 TOWARD MHLALI ROBOTS. TURN RIGHT ONTO 9 CROSS RAILWAY BRIDGE. PICK UP	DS UMHLALI. TURN LEFT AT UMHLALI OFF RAMP.TURN LEFT AT STOP STREET AFTE THE R102 TOWARDS SHAKASKRAAL. PROCEED ALONG THE R102 PASSING STANG AND DROP OFF PASSENGERS. PROCEED TO TURN RIGHT. CROSS BRIDGE TOWAR RETURN TO THE R102 VIA SAME ROUTE. RETURN TO BALLITO TAXI RANK ON THE S	ER OFF RAMP. ER. TURN RDS HULLET
12.12	KZPRERC27359	27 - BALLITO TO ETETE (BALCOMB) (N	IEW)	
	TURN LEFT TO S OFF RAMP. PRO ETETE BALCOM BALCOMB TOW	JOIN N2. PROCEED ALONG N2 TOWAF CCEED TO UMHLALI ROBOT. TURN RIÙ B TOWNSHIP (GPS CO-ORDINATES O NSHIP. DROP OF AND PICK UP PASSE	AT DRIVE. TURN LEFT AT ROBOTS ONTO BALLITO DRIVE. CONTINUE ALONG BALLI RDS UMHLALI. TURN LEFT AT OFF RAMP TO UMHLALI. TURN LEFT AT THE STOP ST BHT ONTO R102 TOWARDS SHAKASKRAAL. CONTINUE ALONG THE R102 THEN TUR F TURN OF: -29.411950, 31.244279). DROP OF AND PICK UP PASSENGERS. PROCEEI INGERS AND RETURN TO THE R102. TURN LEFT ONTO THE R102. PROCEED ALONG 8. RETURN ALONG THE SAME ROUTE TO BALLITO TAXI RANK. PICK UP AND DROP O	REET AFTER N LEFT IN D INTO ETETE THE R102 TO
12.13	KZPRERC27359	76 - BALLITO TO DORINGKOP.		
	LEFT TO JOIN N PROCEED TO U GLEDOWMILL R	2. PROCEED ALONG THE N2 TOWARE MHLALI ROBOTS. TURN RIGHT ONTO OAD, TURN RIGHT ONTO KING SHAKA	AT DRIVE. TURN LEFT AT ROBOT ONTO BALLITO DRIVE. CONTINUE ALONG BALLITO IS UMHLALI. TURN LEFT AT UMHLALI OFF RAMP. TURN LEFT AT STOP STREET AFT THE R102 TOWARDS SHAKASKRAAL. PROCEED ALONG THE R102 TO STANGER. PF A ROAD PROCEED ALONG DOESBURGH ROAD. TURN LEFT TO P10 PASS SHAKAMBI KOP. DROP OF AND PICK UP PASSENGERS. RETURN TO BALLITO TAXI RANK ON TH	ER OFF RAMP. ROCEED ULA,
12.14	KZPRERC27360	25 - BALLITO TO THEMBENI TWO (NE\	V)	
	LEFT TO JOIN N TOWARDS D226 AND DROP OF F	2. PROCEED ALONG THE N2 TOWARE 5. TURN LEFT ONTO THE D226. DROP PASSENGERS. EXIT THEMBENI TWO C FANGER CBD. DROP OF AND PICK UP	AT DRIVE. TURN LEFT AT ROBOT ONTO BALLITO DRIVE. CONTINUE ALONG BALLITO DS UMVOTI TOLL PLAZA. PASS THROUGH UMVOTI TOLL PLAZA AND KEEP LEFT. TAP OF AND PICK UP PASSENGERS. TURN RIGHT AT PALM LAND B&B TO THEMBENI TW IN THE D226. PROCEED TOWARDS THE R102. TURN RIGHT ONTO THE R102. PROCE PASSENGERS. RETURN ON THE SAME ROUTE TO THE BALLITO TAXI RANK. PICK U	KE OFF RAMP /O. PICK UP EED ALONG
12.15	KZPRERC27360	74 - BALLITO TO THEMBENI ONE (NEV	V)	
	TURN LEFT TO S OFF RAMP. PRO SHAKASKRAAL AND PICK UP PA	JOIN N2. PROCEED ALONG THE N2 TO CCEED TO UMHLALI ROBOTS. TURN R AND ETETE. TURN RIGHT JUST AFTE ASSENGERS AND RETURN TO THE R1	AT DRIVE. TURN LEFT AT ROBOTS ONTO BALLITO DRIVE. CONTINUE ALONG BALLI WARDS UMHLALI. TURN LEFT AT OFF RAMP TO UMHLALI.TURN LEFT AT STOP STR IGHT ONTO THE R102 TOWARDS SHAKASKRAAL. CONTINUE ALONG THE R102 PAS: R GROUTVILLE HIGH SCHOOL. TURN INTO D226 AT THEMBENI ONE (MJOSTY STOP) 02. TURN RIGHT ONTO THE R102. PROCEED ALONG THE R102 TO STANGER COD. I IFE TO BALLITO TAXI RANK. PICK UP AND DROP OF PASSENGERS.	REET AFTER SING DROP OFF
12.16	KZPRERC27361	23 - BALLITO TO BALLITO LOCAL (NEV	V)	
	PICK UP AND DP ONTO MINERVA ENTERING COM LEFT INTO JACK TURN LEFT ONT CONTINUE ALOI BECOMES BASII PASSENGERS A TO SHEFFILED D PASSENGERS A PROCEED TO O HEAD TOWNSHI TOWNSHIP. EXI AND DROP OF F COUNTRY CLUE PASSENGERS. F CHECKERS SHO	ROP OF PASSENGERS. CONTINUE ON ROAD, TURN RIGHT ONTO SANDRA I IPENSATION BEACH ROAD. PROCEEL (POWELL ROAD. PROCEED TO BUS 5 OD DOLPHIN CRESENT. CONTINUE AL NG OCEAN DRIVE TOWARDS CHAKAS L HULETT DRIVE. PICK UP AND DROP ENGERS. CONTINUE PASSED SALT R NT CHECKERS SHOPPING CENTRE ON BEACH. PICK UP AND DROP OF PASS T BUS STOP OUTSIDE SASOL GARAC FF RAMP OF N2 TO SHAKAS HEAD BF IP. TURN LEFT OPPOSITE IMBONINI PASSENGERS. PROCEED ON THE RIO 3. PICK AND DROP OF PASSENGERS. RETURN TO BALLITO TAXI RANK ON T DPPING CENTRE, SALT ROCK, CHAKA	AT DRIVE. TURN RIGHT AT ROBOTS ONTO BALLITO DRIVE. PROCEED TOWARDS B. BALLITO DRIVE PASS CALTEX GARAGE. PICK UP AND DROP OF PASSENGERS. TU COAD, PROCEED TOWARDS SPAR. PICK UP AND DROP OF PASSENGERS AT BUS S' ALONG COMPENSATION BEACH ROAD TOWARDS THE BOULEVARD SHOPPING CE STOP OUTSIDE THE BOULEVARD SHOPPING CENTRE. PICK UP AND DROP OF PASS ONG DOLPHIN CRESENT WHICH BECOMES OCEAN DRIVE, PICK UP AND DROP OF PASS ONG DOLPHIN CRESENT WHICH BECOMES OCEAN DRIVE, PICK UP AND DROP OF PASS ONG DOLPHIN CRESENT WHICH BECOMES OCEAN DRIVE, PICK UP AND DROP OF PASS ONG TOLPHIN CRESENT WHICH BECOMES SALT ROCK ROAD. PICK HOTEL OCK HOTEL ON HULETT DRIVE WHICH BECOMES SALT ROCK ROAD. PICK UP AND DCK HOTEL ON HULETT DRIVE WHICH BECOMES SALT ROCK ROAD. PICK UP AND I SALT ROCK ROAD. CONTINUE ON SALT ROCK ROAD TOWARDS SHEFFIELD BEACH ENGERS. CONTINUE TOWARDS TIFFANYS SHOPPING CENTRE. PICK UP AND DROP E. PROCEED TO TURN LEFT ONTO N2 FREEWAY ON RAMP. CONTINUE TOWARDS SIDGE, TURN RIGHT ONTO MAIN ROAD, CONTINUE ON BRIDGE OVER THE N2 TOWA SROVE INTO SHAKAS HEAD TOWNSHIP.PICK AND DROP OF PASSENGERS INSIDE S PARK. TURN LEFT ON MAIN ROAD TOWARDS THE R102. TURN LEFT ONTO THE R11 2, TURN LEFT ONTO BALLITO DRIVE. CONTINUE ALONG BALLITO DRIVE. PASS UMH CONTINUE ALONG BALLITO DRIVE TO BALLITO BUSINESS PARK. PICK UP AND DROP HE SAME ROUTE VIA SHAKAS HEAD, TIFFANYS SHOPPING CENTRE, SHEFFIELD BES S ROCK, BOULEVARD, SPAR, CALTEX AND B.P. PICK UP AND DROP OF PASSENGERS	RN RIGHT TOP UPON NNTRE. TURN ENGERS. PASSENGERS. HICH L. PICK UP AND DROP OF H. PROCEED OF SHAKAS HEAD. SHAKAS HEAD. SHAKAS HEAD J2. PICK UP ILALI IP OF SACH,
12.17	KZPRERC27361	72 - BALLITO TO TINLEY MANOR (NEV	/)	
	ROAD. TURN LE WHICH BECOME BECOMES SALT UMHLALI POLIC ROAD PROCEEI MANOR. PICK U STANGER. PRO	FT ONTO COMPENSATION BEACH RC ES OCEAN DRIVE. CONTINUE ALONG ROCK ROAD. CONTINUE ALONG SAL E STATION TOWARDS SHAKASKRAAL D TOWARDS TINLEY MANOR PASS PA P AND DROP OF PASSENGERS AT TI	AT DRIVE. TURN RIGHT AT ROBOT ONTO BALLITO DRIVE. PROCEED TO COMPENSA DAD. PROCEED ALONG COMPENSATION BEACH ROAD. TURN LEFT ONTO DOLPHIN OCEAN DRIVE WHICH BECOMES HULETT DRIVE. CONTINUE ALONG HULETT DRIVE T ROCK ROAD TOWARDS UMHLALI. TURN RIGHT ONTO R102 AT UMHLALI ROBOTS. . PASS SHAKASKRAAL. PICK UP AND DROP OF PASSENGERS. TURN RIGHT ONTO T LM LAKES. PICK UP AND DROP OF PASSENGERS, PASS UNDER N2 BRIDGE TOWAR ILEY MANOR. RETURN TO THE R102 VIA PALM LAKES. TURN RIGHT ONTO THE R102 CBD. DROP OF AND PICK UP PASSENGERS. RETURN ON THE SAME ROUTE TO BAL CBD. DROP OF AND PICK UP PASSENGERS. RETURN ON THE SAME ROUTE TO BAL	CRESENT WHICH PASS FINLEY MANOR RDS TINLEY 2 TOWARDS



12.19

transport Department: Transport

## GAZETTE LGKZNG39-2020-JAN

**REGION: ALL** 

Province of KwaZulu-Natal

## 12.18 KZPRERC2736221 - BALLITO TO STANGER

KZPRERC2736221 - BALLITO TO STANGER FROM BALLITO TAXI RANK, TURN LEFT RIGHT ONTO MOFFAT DRIVE. TURN RIGHT AT ROBOT ONTO BALLITO DRIVE. CONTINUE ALONG BALLITO DRIVE. TURN RIGHT INTO M4 TOWARDS ZIMBALI. PICK UP AND DROP OF PASSENGERS. PROCEED TO ZIMBALI MAIN ENTRANCE ALONG M4. DROP OF PAD PICK UP PASSENGERS. TURN AROUND AT ZIMBALI MAIN ENTRANCE. PROCEED TO BUS STOP OPPOSITE ZIMBALI. PICK UP AND DROP OF PASSENGERS, RETURN TO BALLITO VIA M4.TURN RIGHT AT ROBOT ONTO BALLITO DRIVE. DROP OF AND PICK UP PASSENGERS AT B.P GARAGE BUS STOP. CONTINUE ON BALLITO DRIVE TOWARDS CALTEX GARAGE. PICK UP AND DROP OF PASSENGERS. PROCEED TO TJUNCTION AT THE END OF BALLITO DRIVE. TURN RIGHT ONTO MINERVA ROAD. KEEP LEFT TO JOIN HAWKINS ROAD. TURN RIGHT ONTO SANDRA ROAD. PICK UP AND DROP OF PASSENGERS. PROCEED ALONG SANDRA ROAD TOWARDS SPAR. TURN RIGHT AT SPAR THEN LEFT TO BUS STOP WHEN ENTERING COMPENSATION BEACH ROAD. PICK UP AND DROP OF PASSENGERS. CONTINUE ALONG COMPENSATION BEACH ROAD PASSING BALLITO LIBRARY TOWARDS BOULEVARD SHOPPING CENTRE. TURN LEFT ONT JACK POWELL ROAD. CONTINUE ALONG JACK POWELL ROAD TOWARDS BUS STOP OPPOSITE BOULEVARD SHOPPING CENTRE. PICK UP AND DROP OF PASSENGERS. CURNILEFT ONTO DOLPHIN CRESENT. CONTINUE ALONG DOLPHIN CRESENT WHICH BECOMES OCEAN DRIVE. PICK UP AND DROP OF PASSENGERS. CONTINUE ALONG OCEAN DRIVE WHICH BECOMES BASIL HULETT DRIVE. PROCEED TOWARDS SALT ROCK HOTEL. PICK UP AND DROP OF PASSENGERS. CONTINUE ALONG BASIL HULLET DRIVE WHICH BECOMES SALT ROCK ROAD. CONTINUE TOWARDS CHECKERS, TURN LEFT INTO CHECKERS. PICK UP AND DROP OF PASSENGERS THEN RETURN TO SALT ROCK ROAD. TURN LEFT ONTO SALT ROCK ROAD AND PROCEED TOWARDS SIFFANYS SHOPPING CENTRE. PICK UP AND DROP OF PASSENGERS AT BUS STOP OUTSIDE SASOL GARAGE OPPOSITE THE TIFFANYS SHOPPING CENTRE. PICK UP AND DROP OF PASSENGERS AT BUS STOP OUTSIDE SASOL GORDSTE THE TIFFANYS SHOPPING CENTRE. PICK UP AND DROP OF PASSENGERS AT BUS STOP OUTSIDE SASOL GARAGE OPPOSITE THE SHAKASKRAAL POST OFFICE. CONTINUE ALONG THE R102 TO MARDS STANG KZPRERC2736270 - BALLITO TO MANGUZI

FROM BALLITO TAXI RANK, TURN RIGHT ONTO MOFFAT DRIVE. TURN LEFT AT THE ROBOT ONTO BALLITO DRIVE. CONTINUE ALONG BALLITO DRIVE. TURN LEFT TO JOIN N2. PROCEED ALONG THE N2 TOWARDS UMHLALI. TURN LEFT AT UMHLALI. OFF RAMP. TURN LEFT AT STOP STREET AFTER OFF RAMP. PROCEED TO UMHLALI ROBOTS. TURN RIGHT ONTO THE R102 TOWARDS SHAKASKRAAL. CONTINUE ON THE R102 PASSING MANDENI, GINGINDLOVU AND TURN LEFT ONTO R66. TURN RIGHT ONTO THE R102 TO MTHUNZINI. PASS EMPANGENI USING THE R102.JOIN THE N2 TO MATUBATUBA. PASS HLUHLUWE AND MKHUZE. TURN RIGHT ONTO P52/1, PASS JOZINI. PROCEED AND TURN RIGHT ONTO P55/2 PROCEED TO OPHONDWENI AND DROP OF PASSENGERS. THEN PROCEED TO JOIN R22. PROCEED UNTIL MANGUZI THEN TURN RIGHT ONTO MANGUZI TAXI RANK. DROP OF PICK UP PASSENGERS. RETURN BACK TO BALLITO ON THE SAME ROUTE. PICK UP AND DROP OF PASSENGERS.

12.20 KZPRERC2736319 - BALLITO TO MELLVILLE (NEW)

> FROM BALLITO TAXI RANK, TURN RIGHT ONTO MOFFAT DRIVE. TURN LEFT AT ROBOT ONTO BALLITO DRIVE. CONTINUE ON BALLITO DRIVE. TURN LEFT TO JOIN N2. PROCEED ALONG THE N10 MOFPAT DRIVE. TORN LEFT AT ROBOT ONTO BALLITO DRIVE. CONTINUE ON BALLITO DRIVE. CONTINUE ALONG THE N10 MOFPAT DRIVE. TORN LEFT AT THE ROBOT ONTO BALLITO DRIVE. TORN LEFT AT THE COFF RAMP. PROCEED TO UMHLALI ROBOT. TURN RIGHT ONTO THE R102 TOWARDS SHAKASKRAAL. CONTINUE ALONG THE R102.TURN LEFT AT THE OFF RAMP. PROCEED TO UMHLALI ROBOT. TURN RIGHT ONTO THE R102 TOWARDS SHAKASKRAAL. CONTINUE ALONG THE R102.TURN LEFT AT THE MELLVILLE UCC INFORMAL TOWNSHIP. (GPS CO-ORDINATES OF TURN OF: -29.374187, 31.254415). DROP OF AND PICK UP PASSENGERS. CONTINUE INSIDE THE MELLVILLE UCC INFORMAL TOWNSHIP. DROP OF AND PICK UP PASSENGERS. RETURN TO THE R102. TURN LEFT AT THE R102 TOWARDS STANGER. PROCEED ALONG THE R102 TO STANGER CBD. DROP OF AND PICK UP PASSENGERS. RETURN ON THE SAME ROUTE TO THE NUMBER OF DRIVENTION OF AND PICK UP PASSENGERS. RETURN ON THE SAME ROUTE TO THE NUMBER OF DRIVENTION OF AND PICK UP PASSENGERS. RETURN ON THE SAME ROUTE TO THE NUMBER OF DRIVENTION OF DRIVENTION OF DRIVENTION OF THE R102.TURN DEFT OF THE NUMBER OF DRIVENTION OF DRI BALLITO TAXI RANK. PICK UP AND DROP OF PASSENGERS

		<b>transport</b> Department: Transport Province of KwaZulu-Natal		GAZETTE LGKZNG39-2020-JAN REGION: ALL	
1)	Application Nun	nber: APP0120670	2)	Gazette Number: LGKZNG39-2020-JAN	
3)	Applicant: M MA ID NO. 67031556 Association: ES		4)	Applicant Address: PO BOX 756 ESTCOURT KWA-ZULU NATAL 3310	
5)	Existing Licence ID NO. NOT APP	Holder: NOT APPLICABLE LICABLE	6)	Existing Licence Holder Address: NOT APPLICABLE	
7)	Type of applicat	ion: NEW OPERATING LICENCE	8)	Operating Licence Number: LGKZN0303000247	
9)	Vehicle Type: M	INIBUS	10)	1 X 15 (SEATED) + 0 (STANDING)	
11)	Region: UTHUK	ELA			
12.1	2202EN2202EN00050183 - ESTCOURT TO MABHALONINI FROM APPROVED TAXI RANK IN MABHALONINI, INTO AND ALONG R103, INTO DRUMMOND ROAD, LEFT INTO ALBERT STREET, RIGHT INTO PHILLIP STREET, INTO ALEXANDRA STREET, INTO ALEXANDRA STREET TAXI RANK AND RETURN ALONG THE FORWARD ROUTE IN REVERSE.				

1		transport			GAZETTE
2		Department:			LGKZNG39-2020-JAN
4	ALL SALES	Transport Province of KwaZulu	-Natal		REGION: ALL
1)	Application Nun	<b>1ber:</b> APP0120671		2)	Gazette Number: LGKZNG39-2020-JAN
3)	Applicant: MH N ID NO. 60022558 Association: UM		SOCIATION	4)	Applicant Address: PRIVATE BAG X825 PORT SHEPSTONE 3276
5)	Existing Licence ID NO. NOT APP	e Holder: NOT APPLICABLE LICABLE		6)	Existing Licence Holder Address: NOT APPLICABLE
7)	Type of applicat	ion: NEW OPERATING LICE	ENCE	8)	Operating Licence Number: NOTAVAILABLE
9)	Vehicle Type: M			10)	1 X 15 (SEATED) + 0 (STANDING)
11) 12.1	Region: UGU-00		RDENE		
	.1 22063U22063V00165427 - UMZUMBE TO HIBBERDENE EXIT 2 TO HIBBERDENE FROM UMZUMBE TAXI RANK TO ALL VILLAGES WITHIN UMZUMBE, NAMES OF THE VILLAGES: KWAHLONGWA FAIRVIEW, MORRISION,MSWILIL,PEAK,STORE,ODEKE,MAGOG,QWABE,MAHLAHLANE,KWAMDAKA,TRIBIAL COURT,COMMUNITY HALL,KWAMADLALA, PICK AND DROP PASSENGERS AND EXIST TO DIFFERENT DESTINATION.PROCEED WITH D150 PASSING FAIRVIEW MISSION, TURN LEFT JOINING M4 TO DURBAN PROCEED STRAIGHT INTO BROOK STREET RANK NO 90. OFFLOAD AND LOAD PASSENGERS AND RETURN TO UMZUMBE RANK IN REVERSE OERDER.				
12.2		165435 - UMZUMBE TO UMZIN	ТО		
	MSWILILI,PEAK, PASSENGERS A STRAIGHT WITH PROCEED WITH	E TAXI RANK TO ALL VILLAGES STORE,ODEKE,MAGOG,QWAB ND EXIST TO DIFFERENT DES R102 TURN RIGHT JOINING FI	E,MAHLAHLANE,KWAAMDAKA TINATION.PROCEED WITHIN REEWAY N2 NORTH,TURN LE ASS SET OF ROBOTS TURN I	A,TRIBIAL D150 PAS FT UMZI	VILLAGES: KWAHLONGWA FAIRVIEW, MORRISION, L COURT,COMMUNITY HALL,KWAMADLALA, PICK AND DROP SSING FAIRVIEW MISSION TURN LEFT JOINING R102 PROCEED INTO NORTH R612,TURN LEFT INTO R612. UMZINTO NRTH NTO MAIN ROAD, RIGHT INTO UMZINTO TAXI RANK DROP OFF LOAD
12.3	22063U22067A00	165443 - UMZUMBE TO PORT	SHEPSTONE		
	MSWILILI,PEAK,S PASSENGERS A	E TAXI RANK TO ALL VILLAGES STORE,ODEKE,MAGOG,QWAB ND EXIST TO DIFFERENT DES	E,MAHLAHLANE,KWAAMDAKA TINATION.PROCEED WITH D1	A,TRIBIAL	VILLAGES: KWAHLONGWA FAIRVIEW, MORRISION, L COURT,COMMUNITY HALL,KWAMADLALA, PICK AND DROP SING FAIRVIEW MISSION TURN RIGHT JOINING R102 PROCEED ANK OFF LOAD AND BACK TO UMZUMBE.
12.4	22063U22067A00	165445 - UMZUMBE TO PORT	SHEPSTONE		
	EXIT 7 TO PORT SHEPSTONE FROM UMZUMBE TAXI RANK TO ALL VILLAGES WITHIN UMZUMBE, NAMES OF THE VILLAGES: KWAHLONGWA FAIRVIEW, MORRISION, MSWILILI,PEAK,STORE,ODEKE,MAGOG,QWABE,MAHLAHLANE,KWAAMDAKA,TRIBIAL COURT,COMMUNITY HALL,KWAMADLALA, PICK AND DROP PASSENGERS AND EXIST TO DIFFERENT DESTINATION.QWABE PROCEED WITH D195 PASS ASSISI CLINIC STRAIGHT TO OSHABENI AND TAKE RIGHT TURN TO BATSTONES DRIFT CROSS UMZIMKHULU BRIDGE TURN LEFT TO SUGSRMILL ROAD AND JOIN NELSON MANDELA DRIVE AND PROCEED TO PORT SHEPSTONE TAXI RANK.				
12.5	22063U22067A00	165459 - UMZUMBE QWABE T	O PORT SHEPSTONE		
	KWAHLONGWA HALL,KWAMADL PROCEED LOUIS	E,QWABE TO PORT SHEPSTON FAIRVIEW, MORRISION, MSWIL ALA, PICK AND DROP PASSEN	LILI,PEAK,STORE,ODEKE,MAC GERS AND EXIST TO DIFFER ST FAITS ROAD TO BATSTON	GOG,QW	L VILLAGES WITHIN UMZUMBE, NAMES OF THE VILLAGES: (ABE, MAHLAHLANE, KWAAMDAKA, TRIBIAL COURT, COMMUNITY STINATION.PROCEED WITH D195 RIGHT TO LOISIANA ROAD T ROAD UMZIMKHULU BRIDGE LEFT TO SUGARMILL ROAD AND
12.6	22063U2206LS10	165425 - UMZUMBE TO DURBA	AN		
	MSWILILI,PEAK, PASSENGERS A R102 TURN RIGH	E TAXI RANK TO ALL VILLAGES STORE,ODEKE,MAGOG,QWAB ND EXIST TO DIFFERENT DES	E,MAHLAHLANE,KWAAMDAKA TINATION.PROCEED TO D150 TH,TURN LEFT EXIT 51 JOINII	A,TRIBIAL PASSIN NG M4 T(	VILLAGES: KWAHLONGWA FAIRVIEW, MORRISION, L COURT,COMMUNITY HALL,KWAMADLALA, PICK AND DROP IG FAIRVIEW MISSION,TURN LEFT JOINING R102 PROCEED WITH O DURBAN PROCEED STRAIGHT INTO BROOK STREET RANK NO 9 ORDER.
12.7	22063U2206LS10	165446 - UMZUMBE TO DURBA	AN AND WEMA		
	VILLAGES: KWAI COURT,COMMU LOISIANA ROAD	E JOINING FREEWAY TO DURE HLONGWA FAIRVIEW, MORRIS NITY HALL,KWAMADLALA, PICI	ION, MSWILILI,PEAK,STORE, K AND DROP PASSENGERS A ERSECTION TURN LEFT, IMM	DEKE,N ND EXIS IEDIATE	I RANK TO ALL VILLAGES WITHIN UMZUMBE, NAMES OF THE VAGOG,QWABE,MAHLAHLANE,KWAAMDAKA,TRIBIAL ST TO DIFFERENT DESTINATION.PROCEED WITH D195, RIGHT ELEFT INTO FREEWAY N2 NORTH PASS TOLLGATE CALLED VRBAN AND WEMA.
12.8	22063U220B5600	165434 - UMZUMBE TO MAGIS	TRATE COURT		
	MSWILILI,PEAK,S PASSENGERS A	E TAXI RANK TO ALL VILLAGES STORE,ODEKE,MAGOG,QWAB	E,MAHLAHLANE,KWAAMDAKA TINATION.PROCEED WITH D1	A,TRIBIAL 50,PASS	VILLAGES: KWAHLONGWA FAIRVIEW, MORRISION, L COURT,COMMUNITY HALL,KWAMADLALA, PICK AND DROP SING FAIRIEW MISSION TURN LEFT JOINING R102,ISIPHOFU ROAD ERSE TO UMZUMBE.
12.9		165444 - UMZUMBE TO WEMA			
	MSWILILI,PEAK, PASSENGERS A R102,TURN RIGH	E TAXI RANK TO ALL VILLAGES STORE,ODEKE,MAGOG,QWAB ND EXIST TO DIFFERENT DES	E,MAHLAHLANE,KWAAMDAKA TINATION.PROCEED WITH D1 TH, PROCEED STRAIGHT TUI	A,TRIBIAL	VILLAGES: KWAHLONGWA FAIRVIEW, MORRISION, L COURT,COMMUNITY HALL,KWAMADLALA, PICK AND DROP SING FAIRVIEW MISSION TURN LEFT JOINING R102 PROCEED WITH SIPINGO LEFT TO JOYNER ROAD AND AT INTERSECTION TURN LEFT

	transport Department: Transport Province of KwaZulu-Natal		GAZETTE LGKZNG39-2020-JAN REGION: ALL
1)	Application Number: APP0120677	2)	Gazette Number: LGKZNG39-2020-JAN
3)	Applicant: SS JWAYI ID NO. 6907265607085 Association: NOT AVAILABLE	4)	Applicant Address: 3084 ITHUBA AVENUE CHESTERVILLE 4091
5)	Existing Licence Holder: NOT APPLICABLE ID NO. NOT APPLICABLE	6)	Existing Licence Holder Address: NOT APPLICABLE
7)	Type of application: NEW OPERATING LICENCE	8)	Operating Licence Number: NOTAVAILABLE
9)	Vehicle Type: OTHER	10)	1 X 16 (SEATED) + 0 (STANDING)
11)	Region: DURBAN CENTRAL		
12.1	KZPRERC2813739 - SCHOLARS AND THEIR PERSONAL EFFECTS: ITHUBA ROAD TO PALMIET PRIMARY SCHOOL STARTING POINT, ITHUBA ROAD PICK UP AT 3080, PICK UP AT 3084, A JOIN MAHLATHI ROAD GO STRAIGHT TURN LEFT JOIN MOLIFE ROAD G CONTINUE TURN LEFT JOIN MOLIFE ROAD GO STRAIGHT TO STOP ST PRINCE BHEKUZULU ROAD GO STRAIGHT PICK UP AT 572 GO STRAIG BHUBESI ROAD PICK UP AT 3254GO STRAIGHT PICK UP SAME ROAD 3 IPHOLA AVENUE GO STRAIGHT PRINCE BHEKUZULU AGAIN GO STRAI ROGHT JOIN NGWENYA ROAD PICK UP 207 TURN BACK TO STOP STR STRAIGHT TO STOP STREET TURN LEFT JOIN BLINKBONNIE ROAD PIC MZIMELA ROAD AGAIN GO STRAIGHT TO STOP STREET JOIN KING CE STRAIGHT AND JOIN RANDLES ROAD GO STRAIGHT TURN LEFT AND DROP OFF AT SPEARMAN PRIMARY SCHOOL GO BACK WITH THE SPE KOTANE ROAD AGAIN GO STRAIGHT TURN LEFT AND JOIN RANDLES JOIN BURNWOOD ROAD DROP OFF AT SYDENHAM PRIMARY SCHOOL CONTINUE STRAIGHT DROP OFF AT S.M. JHAVAMY PRIMARY SCHOOL	GO STRAIGHT TREET TURN R BHT JOIN IPHO 3056 GO BACK IGHT TO STOP REET JOIN MAH- CK UP AT 381 ( TSHWAYO RO JOIN MOSES K FARMAN ROAL ROAD AGAIN ( GO BACK TO	TURN RIGHT JOIN PHAMBUKA ROAD PICK UP AT 1198 GO BACK IGHT JOIN MAHLATHI ROAD AGAIN GO STRAIGHT TURN LEFT JOIN A AVENUE PICK UP AT 530 GO STRAIGHT TURN RIGHT JOIN SAME ROAD GO STRAIGHT TO STOP STREET TURN LEFT JOIN 'STREET TIRN RIGHT JOIN MAHLATHI ROAD GO STRAIGHT TURN ILATHI AGAIN JOIN WIGGINS ROAD PASS THE ROBOTS GO GO BACK THE SAME ROAD TO STOP STREET TURN LEFT JOIN VUSI IAD GO STRAIGHT TURN RIGHT JOIN WATERFALL ROAD GO OTANE ROAD GO STRAIGHT TURN RIGHT JOIN SPEARMAN ROAD 0 GO STRAIGHT TO STOP STREET TURN LEFT JOIN MOSES GO STRAIGHT PASS THE ROBOT JOIN CLAIRE ROAD TURN RIGHT STOP STREET TURN RIGHT JOIN CLAIRE ROAD AGAIN AND

K		transport		
25		transport Department:		GAZETTE
2		Transport		LGKZNG39-2020-JAN
	AND AND SALE	Province of KwaZulu-Natal		REGION: ALL
1)	Application Nur	nber: APP0120678	2)	Gazette Number: LGKZNG39-2020-JAN
3)	Applicant: ME N ID NO. 61051554		4)	Applicant Address: PO BOX36
	Association: GF	ANGE AND WESTGATE TAXI ASSOCIATION		BISLEY 3201
5)	Existing Licence ID NO. NOT APP	e Holder: NOT APPLICABLE PLICABLE	6)	Existing Licence Holder Address: NOT APPLICABLE
7)	Type of applicat	ion: NEW OPERATING LICENCE	8)	Operating Licence Number: NOTAVAILABLE
9)	Vehicle Type: M		10)	1 X 0 (SEATED) + 0 (STANDING)
11)	Region: UMGUN			422
12.1		0049294 - NAPIERVILLE TO CITY TERMINUS PMB (VIA ED		AD) DY CAMPBELL DR. LEFT INTO LANGENHOVEN ROAD, RIGHT INTO
	ARUM ROAD, RI	GHT INTO ROY CAMPBELL DR, RIGHT INTO EUGENE MA NDALE ROAD, RIGHT INTO LONGMARKET STREET, LEFT	ARAIS ROAD	RIGHT INTO SHERVOOD ROAD, RIGHT INTO DEVONSHIRE ROAD, RIGHT INTO SHERVOOD ROAD, RIGHT INTO DEVONSHIRE ROAD, F STREET, LEFT INTO CHURCH STREET, LEFT INTO OLD MARKET
12.2	MARAIS TO TER	MINUS AT NEW PRISON PMB.	TREET, LEFT	INTO EDENDALE ROAD, RIGHT INTO DEVONSHIRE, INTO EUGENE
12.2		136928 - 7. FRANCE/NANAZANE/MPUMELELO. I GRANGE TERMINUS-OFF WHITE TURNBULL (KPR0160		
	ROUTE: WHITE, UNNAMED (MPL	TURNBULL, BAKEWELL, SIKHUMBUSO NGWENYA (SLAN	NGSPRUIT),U	JNNAMED ROAD (NANAŻANE AREA),CORBETT, JORDAAN, ETURN REGGIE HADEBE(RICHMOND),ALEXANDRA, COLLEGE,
	ROOUTE: CHIE RETURN REGGI		P),WEST, CC RANCE AREA	DLEGE, ALEXANDRA, REGGIE HADEBE(RICHMOND), FOXHILL, )ROUTE9C ROUTE 7RETURN ROUTE 9C,UNNAMDE ROAD
	ALTERNATE RO	UTINGS.		
	JORDAAN, UNN HADEBE(RICHM	AMED ROADS(MPUMELELO AREA, ROUTE 9C, ROUTE 7 F	RETURN RO	A(SLANGSPRUIT), UNNAMED ROAD (NANAZANE AREA), CORBETT, JTE 9C, UNNAMED ROADS(FRANCE AREA), ROUTE 9C REGGIE ALAN PATON (DURBAN), LANGALIBALELE(LONGMARKET) RETIEF,
	(RICHMOND),RC	T LUTHULI(COMMERCIAL),ALAN PATON (DURBAN)ALEX NUTE 9C,UNNAMED ROADS(FRANCE AREA) ROUTE 9C, I NUZO NGWENYA(SLANGSPRUIT) BAKEWELL, TURNBULL	ROUTE 7,RE	GGIE HADEBE(RICHMOND), FOXHILL, RETURN REGGIE HADEBE TURNROUTE 9C, UNNAMED ROADS(MPUMELELO
	RESTRICTIONS NONE. SPECIAL CONDI NONE	TIONS		
		NST GRANGE &WESTGATE TAXI ASSOCIATION		
12.3	22069M22068T0	0049291 - GRANGE / WESTGATE TO CITY TERMINAL - PN	ИB	
	JEFFRIES ROAD	, LEFT INTO WHITE ROAD, RIGHT INTO TRELAWNEY RO	DAD, LEFT IN	IGHT INTO JORDAN ROAD, RIGHT INTO CORBETT, LEFT INTO TO RICHMOND ROAD, INTO ALEXANDRA ROAD, LEFT INTO TO RETIEF STREET, LEFT INTO CHURCH STREET, LEFT INTO OLD
		MINUS INTO CEMMERICIAL ROAD, RIGHT INTO LOOP S HMOND ROAD, RIGHT INTO TRELAWNEY ROAD, RIGHT		INTO WEST STREET, INTO COLLEGE, RIGHT INTO ALEXANDRA ROAD TO GRANGE TERMINUS.
12.4		0049293 - GRANGE TERMINUS TO CITY TERMINUS (PMB		
	INTO PENTRITC	H ROAD, LEFT INTO CAMPS DRIFT ROAD, LEFT INTO BA	RNSLEY RE	LEFT INTO HARTFORD ROAD, RIGHT INTO SLANGSPRUIT ROAD, TURN TO CAMPS DRIFT, RIGHT INTO EDENDALE ROAD, RIGHT INTO ET, LEFT INTO BOSHOFF STREET, RIGHT INTO CHURCH STREET,
	BARNSLEY ROA ROAD TO TERM TO WHITE ROAL	D, RETURN TO CAMPS DRIFT ROAD, RIGHT INTO PENTI INUS AT WHITE / TURNBULL ROAD. D, LEFT INTO HARTFORD ROAD, RIGHT INTO SLANGSPR	RITCH ROAD	INTO EDENDALE, LEFT INTO CAMPS DRIFT ROAD, RIGHT INTO INTO SLANGSPRUIT, LEFT INTO HARTFORD, RIGHT INTO WHITE NTO PENTRITCH ROAD, LEFT INTO CAMPS DRIFT ROAD, LEFT INTO
	BARNSLEY RET PIETERMARITZ	ÚRN TO CAMPS DRIFT, RIGHT INTO EDENDALE ROAD, F STREET, LEFT INTO BOSHOFF STREET, RIGHT INTO CH	RIGHT INTÓ I URCH STRE	_ONGMARKET STREET, LEFT TO RITIEF STREET, LEFT INTO ET, LEFT INTO OLD MARKET ROAD TO CITY TERMINUS.
	BARNSLEY ROA			INTO EDENDALE, LEFT INTO CAMPS DRIFT ROAD, RIGHT INTO INTO SLANGSPRUIT, LEFT INTO HARTFORD, RIGHT INTO WHITE

		<b>transport</b> Department: Transport Province of KwaZulu-Nata	I	GAZETTE LGKZNG39-2020-JAN REGION: ALL
12.5	22069M22069M0	0052173 - NAPIERVILLE TO CITY TERM	IINUS (VIA MAYOR'S WALK).	
	ROAD, RIGHT IN LEFT INTO GARE BERG STREET, F MARKET TO CIT	TO ARUM ROAD LEFT INTO ROY CAM JENS ROAD, RIGHT INTO BEVERLEY F RIGHT INTO RETIEF STREET, RIGHT IN Y TERMINUS.	PMB INTO EUGENE MARAIS ROAD, LEFT INTO RO PBELL DR, LEFT INTO NEVILLE ROAD, RIGHT INTO COAD, RIGHT INTO LAFFAN ROAD, LEFT INTO NEV ITO PIETERMARITZ STREET, LEFT INTO BOSHOFF	) NIENABER ROAD, LEFT INTO NEVILLE ROAD, ILLE ROAD, RIGHT INTO MAYOR'S WALK, INTO
	OUTBOUND ROL			
		MINUS INTO COMMERCIAL ROAD, RIG S ROAD TO TERMINUS AT NEW PRISC	HT INTO LOOP STREET LEFT INTO EDENDALE RC N PMB.	OAD, RIGHT INTO DEVONSHIRE ROAD, INTO
12.6	22069M22069M0	0052174 - 5. SLANGSPRUIT TO CITY TI	ERMINUS (PMB).	
	INBOUND ROUTE:FROM SLANGSPRUIT TERMINUS AT MATHUNGA ROAD, INTO SLANGSPRUIT ROAD, INTO BAKEWELL ROAD, LEFT INTO TURNBULL ROAD, INTO WHITE ROAD, TO GRANGE SCHOOL, RETURN TO TURNBULL ROAD, RIGHT INTO BAKEWELL ROAD, RIGHT INTO SLANGSPRUIT ROAD, INTO PENTRICH ROAD LEFT INTO CAMPS DRIFT ROAD, RIGHT INTO EDENDALE, RIGHT INTO LONGMARKET STREET, LEFT INTO RETIEF STREET, LEFT INTO CHURCH STREET, LEFT INTO OLD MARKET ROAD TO CITY TERMINUS.			L ROAD, RIGHT INTO SLANGSPRUIT ROAD,
	DRIFT ROAD, RIG	GHT INTO PENTRICH ROAD, INTO SLA	IMERCIAL ROAD, RIGHT INTO LOOP STREET, LEF NGSPRUIT ROAD, LEFT INTO BAKEWELL, INTO TU D BAKEWELL INTO SLANGSPRUIT ROAD TO TERM	JRNBULL ROAD, INTO WHITE ROAD, TO
12.7	22069M22069M0	0052175 - 6. RICHMOND CREST TO CI	TY TERMINUS (PMB).	
			ITRE / RICHMOND ROAD, INTO ALEXANDRA ROAD RETIEF STREET, LEFT INTO CHURCH STREET, LI	
		XANDRA ROAD, INTO RICHMOND ROA	IMERCIAL ROAD, RIGHT INTO LOOP STREET LEFT AD TO CORNER MURRAY ROAD AND RETURN TO S	

		transport		GAZETTE
27		Department:		LGKZNG39-2020-JAN
		Transport		
	AND SAUKE SAUKE	Province of KwaZulu-Natal		REGION: ALL
1)	Application Nun	nber: APP0120680	2)	Gazette Number: LGKZNG39-2020-JAN
3)	Applicant: SS N ID NO. 79013152		4)	Applicant Address:
		VAMNYANDU TAXI OWNERS ASSOCIATION		Q17 MNYANDU ROAD UMLAZI
				KWA-ZULU NATAL 4066
5)		e Holder: NOT APPLICABLE	6)	Existing Licence Holder Address:
	ID NO. NOT APP	LICABLE		NOT APPLICABLE
7)	Type of applicat	ion: NEW OPERATING LICENCE	8)	Operating Licence Number: NOTAVAILABLE
7) 9)	Vehicle Type: M		3) 10)	1 X 15 (SEATED) + 0 (STANDING)
11)	Region: NINGIZ		107	
12.1		0049765 - UMLAZI SECTION Z TO DURBAN METRO		
		TO NGWENYA GROVE, TURN RIGHT INTO BOYI SIMELAI		HT INTO DINIZULU GROVE, TURN RIGHT INTO BHUBESI PLACE AA, .EFT INTO MUGABE ROAD, LEFT INTO SOUTH SPINAL ROAD AND
12.2	2206QB21004R0	0049766 - UMLAZI SECTION Z TO DURBAN METRO		
				AA AND RETURN RIGHT INTO SOUTH SPINAL ROAD TO CC (A CIRCLE (BB). TURN RIGHT INTO BHAMBATHA STREET, TURN
	LEFT INTO JEQE	ELN, TURN RIGHT INTO MAFUKUZELA STREET, TURN L	EFT INTO MS	2HOBOZA CRESCENT, TURN LEFT INTO MNYANDU ROAD, TURN LEFT INTO SOUTH SPINAL ROAD AND PROCEED AND PROCEED AS
	PER ROUTE 5.		IO JEQE LIN, I	LET TIMTO SOUTH SPINAL ROAD AND PROCEED AND PROCEED AS
12.3	2206QB21004R0	0049767 - UMLAZI SECTION Z TO DURBAN METRO		
	RIGHT INTO 107 LEFT INTO MR60	159, RIGHT INTO SOUTH SPINAL ROAD, TURN INTO (MF	R60), UMBUME	D 2474 AND RETURN ALONG ROAD 2456, RIGHT INTO ROAD 2403, 3ULU ROAD TO Y SECTION PHILANI AREA AND RETURN, TURN RIGHT INTO MAYIBUYE DRIVE, TURN LEFT INTO GUM TREE
12.4	2206QB21004R0	0049768 - UMLAZI SECTION Z TO DURBAN METRO		
		LEFT JOIN UMDLEBE ROAD, RIGHT INTO ROAD 1603 IN		INTO ROAD 1603, TURN RIGHT INTO UMDLEBE ROAD, RIGHT INTO 3, 1702, UNIT 17, TURN RIGHT, JOIN MANGOSUTHU HIGHWAY AND
12.5	2206QB21004R0	0049769 - UMLAZI SECTION Z TO DURBAN METRO		
	ROAD, TURN RIG TURN LEFT INTO JOIN M4 FREEW	GHT INTO ROAD 2403, INTO MAYIBUYE STREET, TURN I D ROAD 421 AND JOIN MANGOSUTHU HIGHWAY, V ROB	LEFT INTO PH OT, PASS EZI TURN LEFT IN	NZANGAKHONA CLOSE AND RETURN RIGHT INTO SOUTH SPINAL AMBILI ROAD, P SECTION, TURN RIGHT INTO MAYIBUYE DRIVE, MBUZINI, PASS MSHIYENI HOSPITAL, PASS REUNION, JOIN M30, ITO FIELD STREET, TURN LEFT INTO PINE STREET, ALONG N REVERSE.
	ROAD, RIGHT IN INTO SARNIA RO	TOMANGOSUTHU HIGHWAY TO SOUTH COAST ROAD F	PASS WEMA,	HT INTO ROAD 1603, INTOEPHRAIM MDALA INTO MAPHUMULO MOBENI, CLAIRWOOD, LEFT INTO EDWIN SWALES VCDRIVE RIGHT WICK AVENUE, RIGHT INTO ALICE STREET, RIGHT INTO MARKET
				ING LEFT INTO EZIMBUZINI TAXI RANK OR PROCEED JOINING OLD OSI ALBERTLUTHULI FREEWAY AND PROCEED TO RANK 101/50.
	HIGHWAY INTO		SI ALBERT LL	PITAL AND TURNING LEFT INTO AN ONRAMP TO MANGOSUTHU ITHULI FREEWAY). LEFT INTO MOORE ROAD OFF RAMP INTO COCEED TO RANK 101/50 ON MARKET ROAD.
	ALTERNATIVE			
	ROAD, INTO LEC		ALICE STREE	RACE, RIGHT INTO STANGER STREET, LEFT INTO ORDNANCE T, RIGHT INTO MARKET ROAD AND PROCEED TO RANK 101/50 ON SE.
	5.6. FROM M4 LEFT INTO MOORE ROAD OFF RAMP INTO WARWICK "AVENUE, RIGHT INTO ALICE STREET, RIGHT INTO GREYSTREET, RIGHT INTO QUEEN STREET AND PROCEED TO RANK ON QUEEN OUTSIDE THE CATHEDRAL, RANK 101 AND RETURN SUBSTANTIALLY ALONG THE SAME ROUTE IN REVERSE.			

		<b>transport</b> Department: Transport <b>Province of KwaZulu-Natal</b>		GAZETTE LGKZNG39-2020-JAN REGION: ALL
1)	Application Nun	nber: APP0120686	2)	Gazette Number: LGKZNG39-2020-JAN
3)	Applicant: AM M ID NO. 81031405 Association: ISI		4)	Applicant Address: 106 COURTOWN CRESCENT AVOCA HILLS DURBAN KWA-ZULU NATAL 4051
5)	Existing Licence ID NO. NOT APP	e Holder: NOT APPLICABLE LICABLE	6)	Existing Licence Holder Address: NOT APPLICABLE
7)	Type of applicat	tion: NEW OPERATING LICENCE	8)	Operating Licence Number: NOTAVAILABLE
9)	Vehicle Type: M	INIBUS	10)	1 X 15 (SEATED) + 0 (STANDING)
11)	Region: NINGIZ	MU 1		
12.1	<ul> <li>2.1 21004R21004R00049471 - CONDITIONS</li> <li>1.PASSENGERS MAY BE PICKED UP AND/OR SET DOWN ONLY AT DESIGNATED TAXI RANK OR TAXI STOP, WHICH SHALL EXCLUDE BUS STOPS.</li> <li>2.ON THE IN BOUND TRIP TO DURBAN, NO PASSENGERS MAY BE PICKED UP EN ROUTE FROM ENTERING THE N2, UNTIL REACHING RANK 49 AND Z TAXI RANKS.</li> <li>3.ON THE RETURN TRIP TO ISIPINGO, NO PASSENGERS MAY BE SET DOWN UNTIL REACING PROSPECTION OR ISIPINGO.</li> <li>4.ENTRY OR RANKING ON PRIVATE PROPERTY IS NOT PERMITTED WITHOUT WRITTEN PERMISSION OF THE LANDLORD, A COPY OF WHICH MUST B SUPPLIED TO THE BOARD.</li> <li>5.WITHOUT HAVING ENTERED INTO AN AGREEMENT WITH OTHER OPERATORS ON A COMMON ROUTE, AS CONTEMPLATED BY SECTION 88(2)(B) OF ACT 22 OF 2000, THE PICKING UP OR SETTING DOWN OF PASSENGERS ON SUCH ROUTE IS NOT PERMITTED. A COPY OF SUCH AGREEMENT MUST BE SUPPLIED TO THE BOARD.</li> <li>6.AT RANKS, WHETHER ON - STREET OR OFF - STREET, ONLY THE TAXIS THAT CAN BE ACCOMODATED IN THE DEMARCATED AREA MAY OCCUPY THE RANK, EXCESS VEHICLES MUST HOLD ELSEWHERE AT DESIGNATED HOLDING AREAS.</li> <li>7.RANK PERMITS OR LETTERS OF AUTHORITY MUST BE PRODUCED IN RESPECT OF ALL RANKS IN MUNICIPAL AREAS, IN PARTICULAR MAJOR TOWNS AND CITIES.</li> <li>8.THE ALLOCATION OF ANY ROUTE OR PORTION OF A ROUTE IS SUBJECT TO THE CONDITION THAT IT HAS BEEN APPROVED AND ALLOCATED IN GOOD FAITH AND THAT SUCH ROUTE WILL BE INVALID SHOULD IT TRANSPIRE THAT THE ROUTE OR PORTION THEREOF WILL, OR HAS CAUSED CONFLICT DUE TO ITHE BOARD OR AS A RESULT OF A ROUTE IS SUBJECT TO THE CONDITION THAT BOARD OR AS A RESULT OF AN ERROR. IN SUCH ROUTE WILL BE INVALID SHOULD IT TRANSPIRE THAT THE ROUTE OR PORTION THE ROAS A RESULT OF AN ERROR. IN SUCH INSTANCE THE OPERATING LICENCE MUST BE RETURNED TO THE BOARD FOR CORRECTION.</li> <li>9.THE VEHICLE MUST BE COVERED BY MOTO VEHICLE INSURANCE AS WELL AS PERSONAL LIABILITY INSURANCE.</li> </ul>			
12.2	FROM ISIPINGO LANE, LEFT INTO SYDNEY ROAD, FIELD STREET, I PROCEED TO M MARKET ROAD, AVENUE, LEFT I ALTERNATE: FF TOYOTA MAIN G DRIVE, TURN AF PROSPECTON F RANK1.3. RETURN ROUTI	D OLD MAIN ROAD, RIGHT INTO PROSPECTION ROAD (R102 INTO WARWICK AVENUE, RIGHT WEST STREET TO THEAT RIGHT INTO COMMERCIAL ROAD. LEFT INTO ALIWAL STREE ARKET ROAD: RANK 49- OFFLOAD.1.1. RETURN ROUTEDUR PROCEED TO JOIN M4, LEFT N2, RIGHT INTO PROSPECTON NTO ISIPINGO TAXI RANK.1.2. ROM ISIPINGO TAXI RANK.ALEXANDRA AVENUE PROCEED SATE, PROCEED ON PROSPECTON ROAD, LEFT INTO JOYNE ROUND AT SAPREF REFINERY GATES, AND PROCEED ON R ROAD, RIGHT INTO N2- AND PROCEED TO RANK 49 AS PER I	2). LEFT I RE LANE ET, LEFT BAN TO N ROAD AS PER ER ROAL EFINERY ROUTE 1	R102), LEFT INTO OLD MAIN ROAD, RIGHT INTO ALEXANDRA ROUTE ONE TO TAXI RANK ON PROSPECTON ROAD OUTSIDE ), LEFT INTO THE EAST AVENUE ROAD. RIGHT INTO REFINERY / DRIVE. RIGHT INTO THE EAST AVENUE, RIGHT INTO AND RETURN ALONG THE SAME ROUTE TO ISIPINGO TAXI

	Image: style="text-align: center;">transport         Department:         Transport         Province of KwaZulu-Nata			GAZETTE LGKZNG39-2020-JAN REGION: ALL
٩	Application Number: APP0120689		2)	Gazette Number: LGKZNG39-2020-JAN
D	Applicant: F PUCKRIAH D NO. 7005115121081 Association: COPSVILLE ALLANDALE TAXI ASSO(		4)	Applicant Address: 35 ALABASTER DRIVE COPSEVILLE PIETERMARITZBURG KWA-ZULU NATAL 3201
	Existing Licence Holder: NOT APPLICABLE D NO. NOT APPLICABLE		6)	Existing Licence Holder Address: NOT APPLICABLE
Гу	ype of application: NEW OPERATING LICENCE		8)	Operating Licence Number: NOTAVAILABLE
/e	/ehicle Type: MINIBUS		10)	1 X 15 (SEATED) + 0 (STANDING)
Re	Region: UMGUNGUNDLOVU			
	(GREYTOWN), CHURCH B. UNNAMED ROAD, P25, BAYNES DRIFT (CHIEF MHLAB C. UNNAMED ROAD, P25, BAYYNES DRIFT (CHIEF MHLAE D. UNNAMED ROAD, P25, BAYNES DRIFT (CHIEF MHLAE OUTBOUND: A. OLD MARKET, LANGALIBALELE(LONGMARKET), MUI AMETHYST, ALABASTER, TRIUMPH, LAZARUS, COPESVII B. OLD MARKET, LANGALIBALELE(LONGMARKET), MUR C. OLD MARKET, LANGALIBALELE, MURPHY, CHURCH, R D. OLD MARKET LANGALIBALELE (LONGMARKET), MUR RESTRICTIONS: ALONG BAYNES DRIFT (CHIEF MHLAB	N),CHURCH -OFF CHURCH (KPC00 IURPHY,CHURCH,BHAI S,TRIUMPH,ALABASTE JNZIMA, MANNING,EA SUNZIMA),MANNING,LO JNZIMA),MANNING,LO HY, CHURCH, BHAMBA LE HANNIVILLE P25 UN HY,CHURCH,EAST MAI TIEF,MANNING,BAYNE 'HY,CHURCH,BOSHOFI JNZIMA) ROAD AND AL	01) TO MBATH. ST,CHU DOP,RE DP,BOS THA(GI INAMME NNING, S DRIF F MANN ONG P2	EZINKETHENI TERMINAL (KPR0196). A (GREYTOWN),MR6,UNNAMED ROAD. THYST,SATINSPAR,AMETHYST,COPESVILLE,BHAMBATHA, IRCH TIEF,CHURCH HOFF,CHURCH REYTOWN, COPESVILLE, AMETHYST, SATINSPAR, ED ROAD BAYNES DRIFT(CHIEF MHLABUNZIMA)P25,UNNAMED ROAD T (CHIEF MHLABUNZIMA),P25,UNNAMED ROAD JING,BAYNES DRIFT(CHIEFMHLABUNZIMA).P25,UNNAMED ROAD. 25 BETWEEN MANNING AVENUE AND COPESVILLE DRIVE ONLY
	B. UNNAMED ROAD, P25, BAYNES DRIFT (CHIEF MHLAB C. UNNAMED ROAD, P25, BAYYNES DRIFT (CHIEF MHLA D. UNNAMED ROAD, P25, BAYYNES DRIFT (CHIEF MHLAE OUTBOUND: A. OLD MARKET, LANGALIBALELE(LONGMARKET), MUI AMETHYST, ALABASTER, TRIUMPH, LAZARUS, COPESVII B. OLD MARKET, LANGALIBALELE(LONGMARKET), MUR C. OLD MARKET, LANGALIBALELE(LONGMARKET), MUR D. OLD MARKET LANGALIBALELE (LONGMARKET) MUR	BUNZIMA), MANNING, LC JNZIMA), MANNING, LOC HY, CHURCH, BHAMBA LE HANNIVILLE P25 UN HY, CHURCH, EAST MAI TIEF, MANNING, BAYNE 'HY, CHURCH, BOSHOFT JNZIMA) ROAD AND AL THIS SECTION OF THI	OOP, DP,B THA INAN NNII S DI F MA ONG E RC	,RE 305 4(G 4MI NG, RIF 4NN 3 P: 3U

<b>A</b>		transport		GAZETTE
2		Department:		-
		Transport		LGKZNG39-2020-JAN
	ASSESSMENTE SALVE	Province of KwaZulu-Natal		REGION: ALL
1)	Application Nun	nber: APP0120693	2)	Gazette Number: LGKZNG39-2020-JAN
3)	Applicant: ST N ID NO. 89041753 Association: TS		4)	Applicant Address: 29517 214 TSHELIMNYAMA PINETOWN 3610
5)	Existing Licence ID NO. 67102103	e Holder: NM NCANANA 360085	6)	Existing Licence Holder Address: P O BOX 7286 PINETOWN PINETOWN KWA-ZULU NATAL 3600
7)	Type of applicat	ion: DECEASED TRANSFER AND NEW OPERATING	8)	Operating Licence Number: LKNKZN0144599
9)	Vehicle Type: M		10)	1 X 9-16 (SEATED) + 0 (STANDING)
11)	Region: DURBA			
12.1	2206R12206RK0	0049302 - TSHELIMNYAMA TO PINETOWN		
	AND THEN TURN DRIVE ALONG T TURN RIGHT INT AND PROCEED RETURN ROUTE	N LEFT INTO ALEXANDER ROAD AND LEFT INTO ALBERT RO, HE RESIDENTIAL AREA AT EMMAUS TO A DESIGNATED PICK TO WESTMEAD ROAD, THEN LEFT INTO RICHMOND ROAD BE TO ANDERSON TAXI RANK IN PINETOWN E BACK TO THE STARTING POINT AT TSHELIMNYAMA: FROM	AD. RIGH (-UP POI ECOMING ANDERS	ICIS ROAD, THEN LEFT INTO RICHMOND ROAD (M1). DRIVE ALONG HT TURN INTO WESTMEAD ROAD AND LEFT INTO EMMAUS ROAD. NT / DROP-OFF POINT AND PROCEED ALONG EMMAUS ROAD, G OLD MAIN ROAD (M31). TURN RIGHT INTO ANDERSON STREET SON TAXI RANK TURN LEFT INTO ANDERSON STREET AND LEFT ALL DROP-OFF POINTS USING THE FORWARD ROUTE IN REVERSE.
12.2	FROM TSHELIM	O AUBREY ROAD. LEFT INTO GILLITS ROAD AND THEN LEFT ANFIELD ROAD AND RIGHT AGAIN INTO RICHMOND ROAD (N	INTO W	ONG RICHMOND ROAD M1 TURN LEFT INTO SWANFIELD ROAD, ESTMEAD TAXI STOP AND RETURN ALONG GILLITS ROAD, TURN /E BACKWARDS TO THE STARTING POINT USING THE FORWARD
12.3	2206R121004R00049304 - TSHELIMNYAMA TO DURBAN, RANK NO. 107: USING THE SAME ROUTE TURN LEFT INTO ABBOT FRANCIS ROAD THEN LEFT AGAIN INTO RICHMOND ROAD (M1), RIGHT TURN INTO AN ON RAMP TO N3 FREEWAY TOWARDS DURBAN, DRIVE ALONG N3 AND TURN LEFT INTO BEREA ROAD NORTH, RIGHT INTO BOTANIC GARDENS, LEFT INTO BEREA ROAD AND TURN LEFT INTO LANCERS ROAD THEN RIGHT INTO WILLS ROAD AND LEFT INTO WARWICK AVENUE AND PARK IN RANK NO.107. RETURN FROM RANK 107 ALONG WARWICK AVENUE AND TURN LEFT INTO CANNONGATE ROAD, RIGHT JOINING AN ON RAMP INTO N3 FREEWAY. PROCEED ALONG AND TURN LEFT ON AN OFF RAMP INTO RICHMOND ROAD (M1) AND DRIVE BACK TO THE STARTING POINT USING THE SAME FORWARD ROUTE IN REVERSE.			
12.4		0049305 - CHARTER SERVICE		
12.5		ERVICES FROM TSHELIMNYAMA TAXI RANK TO POINTS WIT 0049306 - CONDITIONS:	HIN KWA	ZULU-NATAL AND RETURN.
12.5	1.NB. ALL PASSE 2.NO PICK UP OI PASSENGERS W	IN49306 - CUMUTIONS. ENGERS WILL BE PICKED UP AND DROPPED OF IN AREAS D F PASSENGERS WILL BE EFFECTED IN AREAS WHICH DO NO HO ARE BEING CONVEYED DIRECTLY TO THE STARTING PO MAY BE PICK UP AND SET DOWN ONLY AT DESIGANTED T	OT FALL OINT.	UNDER THE JURISDICTION OF THE ASSOCIATION SAVE
	4).ENTRY OR RA			VRITTEN PERMISSION OF THE LANDLORD, A COPY OF WHICH
	5).WITHOUT HAV	/ING ENTERED INTO AN AGREEMENT WITH OTHER OPERAT THE PICKING UP OR SETTING OF PASSENGERS ON SUCH R		A COMMON ROUTE, AS CONTEMPLATED BY SECTION 88(2) (B) OF NOT PERMITTED. A COPY OF SUCH AGREMNET MUST BE
	6).AT RANKS, WI RANK. EXCESS 7.RANK PERMIT PRODUCED	HETHER ON-STREET OR OFF-STREET, ONLY THE TAXIS THA VEHICLES MUST HOLD ELSEWHERE. S OR LETTERS OF AUTHORITY MUST BE IN RESPECT OF ALL RANKS IN MUNICIPAL AREAS, CULAR MAJOR TOWNS AND CITIES AND IN	AT CAN E	BE ACCOMODATED IN THE DEMARCATED AREA MAY OCCUPY THE
	PARTICU 8.THE ALLOCAT GOOD FAITH AN CONFLICT DUE ERROR. IN SUCH	LAR INTER-PROVINCIAL DESTINATIONS. ION OF ANY ROUTE OR PORTION OF A ROUTE IS SUBJECT 1 D THAT SUCH ROUTE WILL BE INVALID SHOULD IT TRANSPI	IRE THA FALSE II D TO THE	

		<b>transport</b> Department: Transport Province of KwaZulu-Natal		GAZETTE LGKZNG39-2020-JAN REGION: ALL
1)	Application Nun	nber: APP0120694	2)	Gazette Number: LGKZNG39-2020-JAN
3)	Applicant: ST No ID NO. 89041753 Association: TS		4)	Applicant Address: 21645 MHLATHUZANE ROAD 21645 TSHELIMNYAMA STREET MARIANHILL PINETOWN 3610
5)	Existing Licence ID NO. 67102103	e <b>Holder:</b> NM NCANANA 360085	6)	Existing Licence Holder Address: P O BOX 7286 PINETOWN PINETOWN KWA-ZULU NATAL 3600
7)	Type of applicat	ion: DECEASED TRANSFER AND NEW OPERATING	8)	Operating Licence Number: LKNKZN0151714
9)	Vehicle Type: M	INIBUS TAXI	10)	1 X 9-16 (SEATED) + 0 (STANDING)
11)	Region: DURBA	N WEST		
12.1	2.1 2206R121004R00049304 - TSHELIMNYAMA TO DURBAN, RANK NO. 107: USING THE SAME ROUTE TURN LEFT INTO ABBOT FRANCIS ROAD THEN LEFT AGAIN INTO RICHMOND ROAD (M1), RIGHT TURN INTO AN ON RAMP TO N3 FREEWAY TOWARDS DURBAN, DRIVE ALONG N3 AND TURN LEFT INTO BEREA ROAD NORTH, RIGHT INTO BOTANIC GARDENS, LEFT INTO BEREA ROAD AND TURN LEFT INTO LANCERS ROAD THEN RIGHT INTO WILLS ROAD AND LEFT INTO WARWICK AVENUE AND PARK IN RANK NO.107. RETURN FROM RANK 107 ALONG WARWICK AVENUE AND TURN LEFT INTO CANNONGATE ROAD, RIGHT JOINING AN ON RAMP INTO N3 FREEWAY. PROCEED ALONG AND TURN LEFT ON AN OFF RAMP INTO RICHMOND ROAD (M1) AND DRIVE BACK TO THE STARTING POINT USING THE SAME FORWARD ROUTE IN REVERSE.			
12.2	1.NB. ALL PASSE 2.NO PICK UP OI PASSENGERS W 3).PASSENGERS 4).ENTRY OR RA MUST BE SUPPL 5).WITHOUT HAV ACT 22 OF 2000, SUPPLIED TO TH 6).AT RANKS, WI RANK. EXCESS 7.RANK PERMIT: PRODUCED I IN PARTIC PARTICUI 8.THE ALLOCATI GOOD FAITH AN CONFLICT DUE C	JED TO THE BOARD. /ING ENTERED INTO AN AGREEMENT WITH OTHER OPERAT THE PICKING UP OR SETTING OF PASSENGERS ON SUCH F HE BOARD. HETHER ON-STREET OR OFF-STREET, ONLY THE TAXIS TH/ VEHICLES MUST HOLD ELSEWHERE. S OR LETTERS OF AUTHORITY MUST BE IN RESPECT OF ALL RANKS IN MUNICIPAL AREAS, CULAR MAJOR TOWNS AND CITIES AND IN LAR INTER-PROVINCIAL DESTINATIONS. ION OF ANY ROUTE OR PORTION OF A ROUTE IS SUBJECT <sup>-1</sup> D THAT SUCH ROUTE WILL BE INVALID SHOULD IT TRANSP	OT FALL OINT. AXI RAN JT THE TORS ON ROUTE IS AT CAN IN TO THE IRE THA FALSE I D TO TH	UNDER THE JURISDICTION OF THE ASSOCIATION SAVE K OR TAXI STOPS, WHICH SHALL EXCLUDE BUS STOPS. WRITTEN PERMISSION OF THE LANDLORD, A COPY OF WHICH A COMMON ROUTE, AS CONTEMPLATED BY SECTION 88(2) (B) OF S NOT PERMITTED. A COPY OF SUCH AGREMNET MUST BE BE ACCOMODATED IN THE DEMARCATED AREA MAY OCCUPY THE CONDITION THAT IT HAS BEEN APPROVED AND ALLOCATED IN IT THE ROUTE OR PORTION THEREOF WILL, OR HAS CAUSED NFORMATION SUPPLIED TO THE BOARD OR AS A RESULT OF AN E BOARD FOR CORRECTION.

		transport		GAZETTE
2		Department:		
		Transport		LGKZNG39-2020-JAN
	SALE STORE	Province of KwaZulu-Natal		REGION: ALL
1)	Application Nun	nber: APP0120695	2)	Gazette Number: LGKZNG39-2020-JAN
3)	Applicant: ST N ID NO. 89041753 Association: TS		4)	Applicant Address: 29517 214 ROAD TSHELIMNYAMA PINETOWN 3610
5)	Existing Licence ID NO. 67102103	e Holder: NM NCANANA 360085	6)	Existing Licence Holder Address: P O BOX 7286 PINETOWN PINETOWN KWA-ZULU NATAL 3600
7)	Type of applicat	tion: DECEASED TRANSFER AND NEW OPERATING	8)	Operating Licence Number: LKNKZN0151713
9)	Vehicle Type: M	INIBUS TAXI	10)	1 X 9-16 (SEATED) + 0 (STANDING)
11)	Region: DURBA	N WEST		
12.1	2206R12206RK0	0049302 - TSHELIMNYAMA TO PINETOWN		
	FORWARD ROUTE:FROM TSHELIMNYAMA TAXI RANK TURN LEFT INTO ABBOT FRANCIS ROAD, THEN LEFT INTO RICHMOND ROAD (M1). DRIVE ALONG AND THEN TURN LEFT INTO ALEXANDER ROAD AND LEFT INTO ALBERT ROAD. RIGHT TURN INTO WESTMEAD ROAD AND LEFT INTO EMMAUS ROAD. DRIVE ALONG THE RESIDENTIAL AREA AT EMMAUS TO A DESIGNATED PICK-UP POINT/ DROP-OFF POINT AND PROCEED ALONG EMMAUS ROAD, TURN RIGHT INTO WESTMEAD ROAD, THEN LEFT INTO RICHMOND ROAD BECOMING OLD MAIN ROAD (M31). TURN RIGHT INTO ANDERSON STREET AND PROCEED TO ANDERSON TAXI RANK IN PINETOWN RETURN ROUTE BACK TO THE STARTING POINT AT TSHELIMNYAMA: FROM ANDERSON TAXI RANK TURN LEFT INTO ANDERSON STREET AND LEFT INTO OLD MAIN ROAD (M31) BECOMING RICHMOND ROAD, DRIVE BACKWARDS TO ALL DROP-OFF POINTS USING THE FORWARD ROUTE IN REVERSE.			
12.2	<ul> <li>2206R12206R1200A9306 - CONDITIONS:</li> <li>1.NB. ALL PASSENGERS WILL BE PICKED UP AND DROPPED OF IN AREAS DESIGNATED BY ETHEKWINI MUNICIPALITY FOR SUCH PURPOSES.</li> <li>2.NO PICK UP OF PASSENGERS WILL BE EFFECTED IN AREAS MICH DO NOT FALL UNDER THE JURISDICTION OF THE ASSOCIATION SAVE PASSENGERS WID ARE BEING CONVEYED DIRECTLY TO THE STARTING POINT.</li> <li>3).PASSENGERS MAY BE PICK UP AND SET DOWN ONLY AT DESIGANTED TAXI RANK OR TAXI STOPS, WHICH SHALL EXCLUDE BUS STOPS.</li> <li>4).ENTRY OR RANKING ON PRIVATE PROPERTY IS NOT PERMITTED WITHOUT THE WRITTEN PERMISSION OF THE LANDLORD, A COPY OF WHICH MUST BE SUPPLIED TO THE BOARD.</li> <li>5).WITHOUT HAVING ENTERED INTO AN AGREEMENT WITH OTHER OPERATORS ON A COMMON ROUTE, AS CONTEMPLATED BY SECTION 88(2) (B) OF ACT 22 0F 2000, THE PICKING UP OR SETTING OF PASSENGERS ON SUCH ROUTE IS NOT PERMITTED. A COPY OF SUCH AGREMNET MUST BE SUPPLIED TO THE BOARD.</li> <li>6).AT RANKS, WHETHER ON-STREET OR OFF-STREET, ONLY THE TAXIS THAT CAN BE ACCOMODATED IN THE DEMARCATED AREA MAY OCCUPY THE RANK. EXCESS VEHICLES MUST HOLD ELSEWHERE.</li> <li>7.RANK PERMITS OR LETTERS OF AUTHORITY MUST BE PRODUCED IN RESPECT OF ALL RANKS IN MUNICIPAL AREAS, IN PARTICULAR MAJOR TOWNS AND CITES AND IN PARTICULAR INTER-PROVINCIAL DESTINATIONS.</li> <li>8.THE ALLOCATION OF ANY ROUTE OR PORTION OF A ROUTE IS SUBJECT TO THE CONDITION THAT IT HAS BEEN APPROVED AND ALLOCATED IN GOOD FAITH ANYING BEEN APPROVED BASED ON INCORRECT OR FALSE INFORMATION SUPPLIED TO THE BOARD OR AS A RESULT OF AN ERROR. IN SUCH INSTANCE THE OPERATIONS UNCORRECT OR FALSE INFORMATION SUPPLIED TO THE BOARD OR AS A RESULT OF AN ERROR. IN SUCH INSTANCE THE OPERATING LICENCE MUST BE RETURNED TO THE BOARD FOR CORRECTION.</li> <li>9.THE VEHICLE WILL BE INVALID SHOULD IT TRANSPIRE THAT THE ROUTE OR PORTION THEREOF WILL, OR HAS CAUSED CONFLICT DUE TO IT HAVING BEEN APPROVED BASED ON INCORRECT OR FALSE INFORMATION SUPPLIED TO THE BOARD OR AS A RESULT OF AN ERROR. IN SUCH INSTANCE THE OPERATING LICENCE MUST BE RETURNED</li></ul>			

		transport Department:		GAZETTE
4		Transport Province of KwaZulu-Natal		REGION: ALL
1)	Application Nur	nber: APP0120707	2)	Gazette Number: LGKZNG39-2020-JAN
3)	Applicant: TA N ID NO. 53022459 Association: M.		4)	Applicant Address: LOT 939 ZWELIBANZI ROAD UMLAZIJ SECTION UMLAZI 4066
5)	Existing Licenc ID NO. NOT APP	e Holder: NOT APPLICABLE PLICABLE	6)	Existing Licence Holder Address: NOT APPLICABLE
7)	Type of applica	tion: NEW OPERATING LICENCE	8)	Operating Licence Number: LGKZN1203000417
9)	Vehicle Type: N	IINIBUS	10)	1 X 15 (SEATED) + 0 (STANDING)
11)	Region: NINGIZ	MU 2		
12.1	220BG92206LS0	0192412 - CORNER OF NGQWELE ROAD AND UK	HOZI ROAD UMLAZI	STATION? DURBAN (ALTERNATIVE).
	INTO ROAD 140 HIGHWAY INTO	3, INTO ROAD 1203, RIGHT INTO ROAD NO 1204 A	AND PROCEED TO E	IG NGQWELE ROAD LEFT INTO MANGOSUTHU HIGHWAY RIGHTR ZINDONGENI OFF LOAD AND LOAD LEFT INTO MANGOSUTHU AY TERRACE, RIGHT INTO SHEPTONE STREET, LEFT INTO PINE IN REVERSE.
12.2	220BG9220BGB	00192413 - CORNER OF NQWELE ROAD AND UKH	IOZI ROAD UMLAZI S	STATION - DALTON ROAD TAXI RANK.
	FROM THE CORNER OF NGWELE ROAD AND UKHOZI ROAD (UMLAZI STATION) ALONG NGQWELE ROAD LEFT INTO MANGOSUTHU HIGHWAY, RIGHT INOT ROAD 1204, LEFT INTO ROAD 1203, INTO ROAD 1403, LEFT INTO PHILA NDWANDWE ROAD, LEFT INTO MANGOSUTHU HIGHWAY AND PROCEED TO EZINDONGENI OFF LOAD AND LOAD, LEFT INTO MANGOSUTHU HIGHWAY INTO M4(SOUTHERN FREEWAY) LEFT INTO EDWIN SWALES OFF RAMP INTO SOUTH COAST ROAD INTO EDWIN SWALES VC DRIVE, INTO UMBILO ROAD, GALE STREET, MOORE ROAD, RIGHT INTO SYNEY ROAD/WILLIAMS ROAD TO DALTON TAXI RANK ALTERNATIVELY SOUTH COAST ROAD, WISLEY ROAD, MAYDON ROAD, LEFT INTO MOORE ROAD INTO WILLAMS ROAD/SYDNEY ROAD TO DALTON TAXI RANK,LOAD AND RETURN IN REVERSE.			
12.3	220BG92202JH0	0192415 - CORNER OF NQWELE ROAD AND UKH	OZI ROAD UMLAZI S	TATION - CLAIRWOOD.
		NER OF NGWELE ROAD AND UKHOZI ROAD (UM GABE ROAD, RIGHT INTO SOUTH SPINAL ROAD F		IG NGQWELE ROAD INTO ROAD 1103, RIGHT INTO SIMELANE 21 CC.
	INTO ROAD 120 INTO PENDLEBU	4 AND PROCEED TO EZINDONGENI OFF LOAD AN	ND LOAD. INTO MAN	ROAD, RIGHT INTO ROAD NO 1103, LEFT INTO ROAD NO 1103, LEFT GOSUTHU HIGHWAY, LEFT INTO OLD SOUTH COAST ROAD, LEFT WDEN ROAD, RIGHT IONTO MONCLAIR ROAD, RIGHT INTO WOOD
12.4	220BG9220BGC	00192418 - CORNER OF NGQWELE ROAD AND UP	KHOZI ROAD UMLAZ	I STATION - BLUFF.
	INTO ROAD NO HIGHWAY M4(S INN ROAD AND PROCEED TO S	403 RIGHT INTO VENI YENI ROAD, RIGHT INTO S OUTHERN FREEWAY), HIMALAYS OFF RAMP INT PROCEED RIGHT INTO TARA ROAD INTO WESLE OUTH COAST ROAD, LEFT INTO SOUTH COAST F	OLOMON MAHLANG O SERVICES ROAD F Y ROAD, LEFT INTO ROAD RIGHT INTO M	IG NGQWELE ROAD LEFT INTO MANGOSUTHU HIGHWAY,LEFT U ROAD, LEFT INTO MANGOSUTHU HIGHWAY, MANGOSUTHU RIGHT INTO DURANTA ROAD, LEFT INTO TARA ROAD, INTO GRAY'S LIGHT HOUSE ROAD, LEFT INTO BLUFF ROAD (M16), AND ANGOSUTHU HIGHWAY AND PROCEED TO THE STARING POINT AS ALONG THE ROUTE OTHER THEN THOSE DESTINED FOR UMLAZI.
12.5	220BG92202JB0	0192419 - CORNER OF NQWELE ROAD AND UKH	OZI ROAD UMLAZI S	TATION – JACOBS.
	ROAD, RIGHT IN (EZINDONGENI) ROAD, LEFT INT COAST ROAD A	ITO UKHOZI ROAD, LEFT INTO MANGOSUTHÙ HIG OFFLOAD AND LOAD, INTO MANGOSUTHU HIGH O LANSDOWNE ROAD, RIGHT INTO LERWICK RC ND RETURN ALONG THE SAME ROUTE.	GHWAY AND PROCE WAY, M4(SOUTHER DAD, LEFT INTO CHA	IG NGQWELE ROAD LEFT INTO ROAD NO 804, INTO ZIHLAHLA ED TO CORNER OF ROAD NO 1202 AND MANGOSUTHU HIGHWAY N FREEWAY), HIMALAYAS ROAD OFF RAMP, RIGHT INTO DURANTA MBERLAIN ROAD, LEFT INTO BLUFF ROAD, LEFT INTO SOUTH
12.6		00192420 - CORNER OF NQWELE ROAD AND UKH		NTO HIMALAYAS ROAD AND CONTINUE AS PER ROUTE (A) ABOVE. TATION – PINETOWN
	FROM THE CORNER OF NGWELE ROAD AND UKHOZI ROAD (UMICLI NGND GIND ELEMINATION A UMICLI NGND GI			
12.7	220BG92206L70	0192421 - CORNER OF NQWELE ROAD AND UKH	OZI ROAD UMLAZI S	TATION, SPRINGFIELD PARK.
	INTO JOSIAH DL OFFLOAD AND I AREA, DROPPIN SEACOW LAKE UMLAZI ALONG CONDITIONS: N DESTINED FOR	AMINI ROAD, INTO ROAD 1102, LEFT INTO RÒAD LOAD PROCEED FROM MANGOSUTHU HIGHWAY IG OFF PASSENGERS AND PICKING UP AT DESIC TO INANDA ROAD (M21) AT ROCHDALE PARK INT THE SAME ROUTE IN REVERSE. O PASSENGER MAY BE PICKED UP AT SPRINGFI UMLAZI.	1103, RIGHT ÍNTO N INTO ANS ALONG N GNATED TAXI STOPS FERSECTION TURN F ELD PARK OR ALON	IG NGQWELE ROAD, RIGHT INTO MANGOSUTHU HIGHWAY, LEFT MANGOSUTHU HIGHWAY AND PROCEED TO EZINDONGENI, I2, RIGHT INTO INANDA ROAD (M21) TO SPRINGFIELD INDUSTERIAL & AND TURN LEFT INTO SEACOW LAKE ROAD AND RETURN ALONG RIGHT INTO INANDA ROAD, LEFT ONTO N2 AND RETURN TO G INANDA ROAD AND SEACOW LAKE ROAD OTHER THAN THOSE
12.8		0192422 - CORNER OF NGQWELE ROAD AND UK		
	JASIAH DLAMIN INTO SINQANDU INTO ROAD 110 FREEWAY), M13	I ROAD, RIGHT INTO MPEVU ROAD , LEFT INTO R J ROAD AND RETURN ALONG ISINQANDU ROAD J 3, RIGHT INTO MANGOSUTHU HIGHWAY AND PRI	COAD 108075 AND RE INTO SOQALABA AV OCEED TO EZINDON PLETON ROAD, LEF	KHOZI ROADRIGHT INTO MANGOSUTHU HIGHWAY, LEFT INTO ETURN, LEFT INTO MPEVU ROAD, LEFT INTO SOQALABA AVENUE ENUE, RIGHT INTO MPEVU ROAD, RIGHT INTO ROAD 1002, LEFT IGENI, OFFLOAD AND LOAD, N2 FREEWAY, N3(WESTERN F INTO OLD MAIN ROAD, LEFT INTO CROMPTON STREET, RIGHT ME ROUTE IN REVERSE.

No. 2163 197



**transport**Department:

Transport Province of KwaZulu-Natal GAZETTE

REGION: ALL

12.9 220BG92206R400192423 - CORNER OF NGQWELE ROAD AND UKHOZI ROAD UMLAZI STATION - WESTMEAD (PINETOWN). FROM THE CORNER OF NGWELE ROAD AND UKHOZI ROAD (UMLAZI STATION) ALONG NGQWELE ROAD INTO ROAD 1103, LEFT INTO ROAD 1024 AND PROCEED TO EZINDONGENI OFFLOAD AND LOAD. N2 FREEWAY, N3 (WESTERN FREEWAY), RIGHT INTO RICHMOND ROAD, LEFT INTO WESTMEAD ROAD, RIGHT INTO ALBERT ROAD, LEFT INTO ALEXANDRA ROAD, LEFT INTO TRAFFORD ROAD, RIGHT INTO GILLITS ROAD, LEFT INTO RICHMOND ROAD, RIGHT INTO ALBERT ROAD, LEFT INTO ALEXANDRA ROAD, LEFT INTO TRAFFORD ROAD, RIGHT INTO GILLITS ROAD, LEFT INTO RICHMOND ROAD, INTO OLD MAIN ROAD, RIGHT INTO ROAD STREET, RIGHT INTO HILL STREET AND PROCEED TO TAXI RANK AND PROCED T AND RETURN ALONG THE SAME ROUTE IN REVERSE 12.10 220BG9220BG500192407 - CORNER OF NGQWELE ROAD AND UKHOZI ROAD UMLAZI STATION - EMAWELENI. FROM CORNER OF NGQWELE ROAD AND UKHOZI ROAD (UMLAZI STATION) ALONG NGQWELE ROAD LEFT INTO ROAD 804 INTO ZIHLAHLA ROAD RIGHT INTO UKHOZI ROAD LEFT INTO MANGOSUTHU HIGHWAY AND PROCEED TO CORNER OF ROAD 1202 AND MANGOSUTHU HIGHWAY (EZINDONGENI) OFF LOAD AND LOAD TURN LEFT INTO ROAD NO 2003 AND PROCEED TO EMAWELENI AND RETURN TO UMLAZI STATION ALONG OF THE ROUTES BELOW. 12.11 220BG9220BGA00192408 - CORNER OF NQWELE ROAD AND UKHOZI ROAD UMLAZI STATION - EMSHIYENI HOSPITAL. FROM THE CORNER OF NGWELE ROAD AND UKHOZI ROAD (UMLAZI STATION) ALONG UKHOZI ROAD TURN LEFT INTO MANGOSUTHU HIGHWAY AND PROCEED TO CORNER OF ROAD NO 1202 AND MANGOSUTHU HIGHWAY (EZINDONGENI) OFF LOAD AND LOADTURN LEFT INTO THE ROAD LEADING TO MSHIYENI HOSPITAL DROPPING OFF AND PICKING UP PASSENGERS AND RETURN TO UMLAZI STATION ALONG ANY OF THE ROUTE BELOW. 12.12 220BG9220BG600192409 - CORNER OF NGOWELE ROAD AND UKHOZI ROAD UMLAZI STATION - EZIMBUZINI FROM THE CORNER OF NGWELE ROAD AND UKHOZI ROAD (UMLAZI STATION) ALONG NGQWELE ROAD RIGHT INTO MANGOSUTHU HIGHWAY LEFT INTO JOSAIH DLAMINI ROAD, INTO ROAD NO 11/02 LEFT INTO ROAD NO 1103 RIGHT INTO MANGOSUTHU HIGHWAY AND PROCEED TO EZINDONGENI OFF LOAD AND LOAD TURN RIGHT INTO VENI YENI ROAD INTO ROAD NO 12 INTO OLD SOUTH COAST ROAD TO REUNION STATION TO DROP OFF PASSENGERS AND RETURN ALONG OLD SOUTH COAST ROAD INTO ROAD NO 12 AND PROCEED TO EZIMBUZINI TAXI RANK. 220BG921004R00192410 - CORNER OF NQWELE ROAD AND UKHOZI ROAD UMLAZI STATION - DURBAN (PINE STREET TAXI RANK). 12.13 FROM THE CORNER OF NGWELE ROAD AND UKHOZI ROAD (UMLAZI STATION) ALONG UKHOZI ROAD RIGHT INTO MANGOSUTHU HIGHWAY LEFT INTO JOSIAH DLAMINI ROAD RIGHT INTO MPEVU ROAD LEFT INTO ROAD NO 108075 AND RETURN LEFT TO MPEVU ROAD LEFT INTO SOQALABA AVENUE INTO SIQANDU ROAD AND RETURN ALONG SINQANDU INTO SOQALABA AVENUE RIGHT INTO MPEVU ROAD RIGHT INTO ROAD NO 1002 LEFT INTO ROAD 1103 RIGHT INTO MANGOSUTHU HIGHWAY AND PROCEED TO EZINDONDENI OFF LOAD AND LOAD TURN INTO THE M4 RIGHT INTO WEST STREET, FIELD STREET TO PINE TAXI RANK. 12.14 220BG921004R00192411 - CORNER OF NGQWELE ROAD AND UKHOZI ROAD UMLAZI STATION - DURBAN (UNIVERSITY AVENUE TAXI RANK) FROM THE CORNER OF NGWELE ROAD AND UKHOZI ROAD (UMLAZI STATION) ALONG NGQWELE ROAD LEFT INTO ROAD NO 1204 AND PROCEED TO EZINDONGENI OFFLOAD AND LOAD TURN INTO M4 LEFT INTO MOORE ROAD WARWICK AVENUE, ALICE STREET RIGHT INTO GREY STREET, PINE STREET, RUSSEL ROAD, LOPOLD ROAD, MARKET, SERVICE ROAD, UNIVERSITY AVENUE TAXI RANK. 12.15 220BG9239BJZ00192416 - CORNER OF NQWELE ROAD AND UKHOZI ROAD UMLAZI STATION - SOUTH COAST ROAD FROM THE CORNER OF NGWELE ROAD AND UKHOZI ROAD (UMLAZI STATION) ALONG NGQWELE ROAD INTO ROAD 1103,RIGHT INTO MABHUDA ROAD, LEFT INTO MQANGALA ROAD, RIGHT INTO MAPHUTHA ROAD AND RETURN ALONG MAPHUTHA ROAD, LEFT INTO MQANGALA ROAD, RIGHT INTO MAPHUTHA ROAD AND RETURN ALONG NAPHUTHA ROAD, RIGHT INTO MABHUDA ROAD, RIGHT INTO ROAD NO 1103, LEFT INTO ROAD NO 1204 AND PROCEED TO EZINDONGENI OFFLOAD AND LOAD INTO MANGOSUTHU HIGHWAY, OLD SOUTH COAST ROAD, SOUTH COAST ROAD, RIGHT INTO SIRDAR ROAD AND RETURN ALONG SOUTH COAST ROAD, RIGHT INTO MANGOSUTHU HIGHWAY TO UMLAZI,RETURN IN REVERSE. RESTRICTION: NO PICKING UP OF PASSENGERS WITHIN THE MONTCLAIR AREA FROM ENTERING PENDLEBURY ROAD UNTIL REACHING SOUTH COAST ROAD

Department: Transport         LGKZNG39-2020-JAN REGION: ALL           1         Application Number: APPOI20716         2         Gazette Number: LGKZNG38-2020-JAN           3         Application Number: APPOI20716         2         Gazette Number: LGKZNG38-2020-JAN           4         Applicant Address: MAGUNDERKKENI LOCATION BULWER & DONNYBROOK TAXI ASSOCIATION         2         Gazette Number: LGKZNG38-2020-JAN           5         Existing Leence Holder: NOT APPLICABLE         0         Existing Leence Holder Address: MOJ ADDRESKKENI LOCATION BULWER         MOJ APPLICABLE           7         Type of application: NEW OPERATING LICENCE         8)         Operating Leence Holder Address: NOT APPLICABLE           9)         Vehick Type: MINIBUS         10         1 X 14 (SEATED) + 0 (STANDING)           11         Region: SISONKE         10         1 X 14 (SEATED) + 0 (STANDING)           12.1         2008722080T0001145 - DONNYBROOK TO PIETERMARITZBURG         INNOUND           13         Region: SISONKE         10         1 X 14 (SEATED) + 0 (STANDING)           14.1         2008722080T0001145 - DONNYBROOK TO PIETERMARITZBURG         INNOUND           15.2         Construction KINGNO ROUTE - PASSING (MR23) TO BOUMPRIX TERMINAL OFF PINE-MAVELOCK (MPC0037), ROUTE - PASSING HAVELOCK STREET, PINE STREET, RETER TREET, MOSES MABHIDA (EDENDALE) ROAD, RACK (MC0037), OUTBOUND.           12.2         2008072080			transport		GAZETTE
Transport         REGION: ALL           1         Application Number: APPO120715         2)         Gazette Number: LGKZNG39 2020-JAN           3)         Applicant: ET SOSIBO         1)         Magnicant: ET SOSIBO         1)           3)         Association: BLUWER & DOM/YBROOK TAXI ASSOCIATION         2)         Gazette Number: LGKZNG39 2020-JAN           4)         Magnicant: ET SOSIBO         10         Magnicant: ET SOSIBO         10           6)         Existing Licence Holder: NOT APPLICABLE         6)         Existing Licence Holder Address: NOT APPLICABLE           7)         Type of application: NEW OPERATING LICENCE         8)         Operating Licence Holder Address: NOT APPLICABLE           11         Region: SISONKE         10)         1 X 14 (SEATED) + 0 (STANDING)           12.1         Izosefizzostrosetinat- DOM/YBROOK TO PIETERMARITZBURG INSOUND         10         1 X 14 (SEATED) + 0 (STANDING)           12.1         Izosefizzostrosetinat- DOM/YBROOK TO PIETERMARITZBURG         INSOUND         FROM: EXAMPTIC STREET, INTERMARIZ STREET, INTERMARIZ STREET, INTERMARIZ STREET, INTERMARIZ STREET, INTERMARIZ STREET, RETER ODM/YBROOK TAXI TERMINAL-OFF PINE/MAVELOCK (MPC0037), ROUTE - PASSING HAVELOCK	2				
Instruction         Control of invalution water           1         Application Number: INVALUENT & UNALULENT & UNALULE			Transport		
3         Applicant: BT SOSIBO ID NO. 712015417083 Association: BULWER & DONNYBROOK TAXI ASSOCIATION         4         Applicant Address: MNOUNDERWENT LOCATION BULWER           5         Existing Licence Holder: NOT APPLICABLE ID NO. NOT APPLICABLE         6)         Existing Licence Holder Address: NOT APPLICABLE           7         Type of application: NEW OPERATING LICENCE ID NO. NOT APPLICABLE         6)         Existing Licence Holder Address: NOT APPLICABLE           9)         Vehicle Type: MINIEUS 10)         1X 14 (SEATED) + 0 (STANDING)           112         2208872089700051145 - DONNYBROOK TO PIETERMARITZBURG INBOUND FROM: DONNYBROOK ROUTE - PASSING: (MR23), MR7, MOSES MABHIDA (EDENDALE) ROAD, LANGALIBALELE (LONGMARKET) STREET, RETET FROME DONNYBROOK ROUTE - PASSING: (MR23), MR7, MOSES MABHIDA (EDENDALE) ROAD, LANGALIBALELE (LONGMARKET) STREET, RETET FROME BAVERSTOCK TAXI TERMINAL-OFF PINEHAVELOCK STREET TO BAVERSTOCK TAXI TERMINAL-OFF PINEHAVELOCK STREET, PINE STREET, NOSES MABHIDA (EDENDALE) ROAD, MR7, MR23 TO DONVERGOK           12.1         220807208070005151 - DONVERGOK TO CREIGHTON.           NOUTE - PASSING: NR23, MR8,P83 TO BULWER, ROUTE - PASSING: NR23, MR8,P83,P823 TO BULWER, ROUTE - PASSING: NR23, MR8,P83,P823 TO BULWER,           12.3         220807200870005115 - DONVERGOK TO CREIGHTON.           NOUTEOUND: FROM IDDIVERSOK ROUTE - PASSING: NR23, MR8,P83,P82,P72,D1345,D1349           100 COND FROM: LONGO ROUTE - PASSING: MR23, MR8,P427,D1345,D1349           12.4         22080720870001716 - BULWER ROUTE - PASSING: MR23, MR7, MOSES MABHIDA (EDENDALE) ROAD, ARCHE GUMEDE (NEWPORT) RO		AND STATUTE SALVE	Province of KwaZulu-Natal		REGION: ALL
ID         No. 7812015417083         MikQUNDEKWENI LOCATION           Association: BULWER & DONNYBROOK TAXI ASSOCIATION         BULWER         3244           S         Existing Licence Holder: NOT APPLICABLE         6)         Existing Licence Holder Address: NOT APPLICABLE           7)         Type of application: NEW OPERATING LICENCE         8)         Operating Licence Number: NOTAVAILABLE           9)         Vehicle Type: MINIBUS         10)         1 X 14 (SEATED) + 0 (STANDING)           11         Region: SIGONKE         10)         1 X 14 (SEATED) + 0 (STANDING)           12.1         22085722085700051145 - DONNYBROOK TO PIETERMARITZBURG         INBOUND           INBOUND         FROM DONNYBROOK, ROUTE - PASSINC: (MR23), MR7, MOSES MABHIDA (EDENDALE) ROAD, LANGAUBALELE (LONGMARKET) STREET RETIEF           STREET, PITERMARIZ STREET, HAVELOCK STREET TO BAVERSTOCK TAXI TERMINAL-OFF PINEHAVELOCK (KPC0037), OUTEO-UNED:         INBOUND: FROM DONNYBROK           12.2         22086722089010051152 - CENTECOW MISSION TO IXOPO.         INBOUND: FROM UNDERBERG           INBOUND: FROM UNDERBERG         INBOUND: FROM UNDERBERG         INBOUND: FROM UNDERBERG           INBOUND: FROM: IXOPO ROUTE - PASSING: MR23, MR8, MR23 TO BULWER.         IOTEONTOCOW MISSION           12.4         22086722089U0051152 - CENTECOW MISSION TO IXOPO.         INBOUND: FROM: RUUTE RETOR OUTE- PASSING: MR23, MR8, MR27, D1349           10	1)	Application Nur	nber: APP0120715	2)	Gazette Number: LGKZNG39-2020-JAN
5)         Existing Licence Holder: NOT APPLICABLE         6)         Existing Licence Holder Address: NOT APPLICABLE           7)         Type of application: NEW OPERATING LICENCE         8)         Operating Licence Number: NOTAVAILABLE           9)         Vehicle Type: MINBUS         10)         1 X 14 (SEATED) + 0 (STANDING)           111         Region: SISONKE         10)         1 X 14 (SEATED) + 0 (STANDING)           121         220897208570051145 - DONNYBROOK TO PIETERMARITZBURG         INBOUND           FRAM: DAVE DONNYBROOK, ROUTE - PASSING: (MR23), MR7, MOSES MABHIDA (EDENDALE) ROAD, LANGALIBALELE (LONGMARKET) STREET, RETER           STREET, PITERMARTZ STREET, HAVELOCK STREET TO BAVERSTOCK TAXI TERMINAL-OFF PINEHAVELOCK (KPC0037), ROUTE - PASSING HAVELOCK STREET, PINE STREET, MOSES MABHIDA (EDENDALE) ROAD, MR7, (MR23) TO DONYBROOK           122         22089722088700051151 - DONNYBROOK TO CREIGHTON.         INBOLIND: FROM UNDERBERG           123         22089722088700051137 - DONYBROOK TO CREIGHTON.         OUTBOUND: FROM UNDERBERG           124         22089722089100351147 - BULWER TO DURBAN         OUTBOUND: FROM UNDERBERG           124         22080722089100351147 - BULWER TO DURBAN         MR23           125         2208072000051147 - BULWER TO DURBAN         MR8, MR8, MR30, MR32, MR32, MR32, MR32, MR32, MR32, MR32, MR33, MR32, MR33, MR32, MR33, MR34, MOSAD, CROMPTON ROAD, MR3, M33, N3 TO DURBAN.           0UTBOUND: FROM INDERCENT DO UNDERBERG	3)	ID NO. 78120154	17083	4)	MNQUNDEKWENI LOCATION
7)       Type of application: NEW OPERATING LICENCE       8)       Operating Licence Number: NOTAVAILABLE         9)       Vehicle Type: MINIBUS       10)       1 X 14 (SEATED) + 0 (STANDING)         11       Region: SISONKE       10)       1 X 14 (SEATED) + 0 (STANDING)         12.1       22089722089700051145 - DONNYBROOK TO PIETERMARITZBURG       INBOUND         PROM: DONNYBROOK ROUTE - PASSING: (MR23), MR7, MOSES MABHIDA (EDENDALE) ROAD, LANGALBALELE (LONGMARKET) STREET, RETEF         STREET, PIEERAMARTZ STREET, HAVELOCK STREET TO BAVERSTOCK TAXI TERMINAL-OFF PINE/HAVELOCK (KPC0037), ROUTE - PASSING HAVELOCK STREET, PINE STREET, MOSES MABHIDA (EDENDALE) ROAD, MR7, (MR23) TO DONNYBROOK.         12.2       22080722080710051145 - DONNYBROOK TO CREIGHTON.         INBOUND: FROM DONNYBROOK       CREIGHTON.         NUTE - PASSING: MR23 MR8,7246 TO CREIGHTON.         NUTE - PASSING: PA6, MR8,876 TO BULWER         12.3       2208072208010051154 - CENTECOW MISSION TO IXOPO.         NBOUND: FROM INDERBERG       ROUTE - PASSING: D722 MR3, MR8,P427,D1345,D1349         12.4       22080L020106105116 - EASSING: D722 MR23, MR7, MOSES MABHIDA (EDENDALE) FOAD, ARCHIE GUMEDE (NEWPORT) ROAD, GLAD         NBOUND FROM: BULWER, ROUTE - PASSING: D722 MR23, MR7, MOSES MABHIDA (EDENDALE) FOAD, ARCHIE GUMEDE (NEWPORT) ROAD, GLAD         ND CUTEOUND:       FROM: DURBAN ROUTE - PASSING: D722 MR23, MR7, MOSES MABHIDA (EDENDALE) FOAD, ARCHIE GUMEDE (NEWPORT) ROAD, GLAD <td< th=""><th>5)</th><th></th><th></th><th>6)</th><th>Existing Licence Holder Address:</th></td<>	5)			6)	Existing Licence Holder Address:
<ul> <li>y Vehicle Type: MINIBUS</li> <li>1) 1 X 14 (SEATED) + 0 (STANDING)</li> <li>12.1 22080720080100051145 - DONNYBROOK TO PIETERMARITZBURG</li> <li>INBOUND</li> <li>FROM: DONNYBROOK, ROUTE - PASSING: (MR23), MR7, MOSES MABHIDA (EDENDALE) ROAD, LANGALIBALELE (LONGMARKET) STREET, RETER</li> <li>STREET, PITERMARITZ STREET, HAVELOCK STREET TO BAVERSTOCK TAXI TERMINAL-OFF PINEHAVELOCK (KPC0037).</li> <li>OUTBOUND:</li> <li>FROM: BAVERSTOCK TAXI TERMINAL-OFF PINEHAVELOCK (KPC0037), ROUTE - PASSING:HAVELOCK (KPC0037).</li> <li>OUTBOUND:</li> <li>INBOUND: FROM DONNYBROOK TO CREIGHTON.</li> <li>INBOUND: FROM DONNYBROOK TO CREIGHTON.</li> <li>OUTBOUND: FROM UNDERBERG</li> <li>ROUTE - PASSING: MR23 TO BULWER.</li> <li>12.2 2008722089100051151 - DONNYBROK TO CREIGHTON.</li> <li>OUTBOUND: FROM UNDERBERG</li> <li>ROUTE - PASSING: MR28, MR8, P28 MR23 TO BULWER.</li> <li>12.3 200872208910051152 - CENTECOW MISSION TO DXOPO.</li> <li>INBOUND FROM: INDOPROBERG</li> <li>ROUTE - PASSING: MR28, MR8, P28 MR23 TO BULWER.</li> <li>12.4 2008021004R00051147 - BULWER TO DURBAN</li> <li>INBOUND FROM: INDOP ROUTE - PASSING: MR23, MR8, MR29, M1345, P427, MR8, MR23</li> <li>TO KOPO.</li> <li>OUTBOUND: FROM UNDERBERG</li> <li>ROUTE - PASSING: D782, MR23, MR7, MOSES MABHIDA (EDENDALE) ROAD, ARCHIE GUMEDE (NEWPORT) ROAD, GLAD MARKET, N3, MI3, OLD MAIN ROAD, CROMPTON ROAD, ARCHIE GUMEDE (NEWPORT) ROAD, GLAD MARKET, N3, MI3, OLD MAIN ROAD, CROMPTON ROAD, ARCHIE GUMEDE (NEWPORT) ROAD, GLAD MARKET, N3, MI3, OLD MAIN ROAD, CROMPTON ROAD, ARCHIE GUMEDE (NEWPORT) ROAD, GLAD MARKET, N3, MI3, OLD MAIN ROAD, CROMPTON ROAD, ARCHIE GUMEDE (NEWPORT) ROAD, GLAD MARKET, N3, MI3, OLD MAIN ROAD, CROMPTON ROAD, ARCHIE GUMEDE (NEWPORT), ROAD, GLAD MARKET, N3, MI3, OLD MAIN ROAD, CROMPTON ROAD, ARCHIE GUMEDE (NEWPORT), ROAD, GLAD MARKET, N3, MI3, OLD MAIN ROAD, CROMPTON ROAD, ARCHIE GUMEDE (NEWPORT), ROAD, GLAD FROM BULWER, ROUTE - PASSING: P126 TO ADDIANE, GLADYS MANZI (MURRAY)ROAD, ARCHIE GUMEDE (NEWPORT), MOSES MABELIDA (OUTBOUND FROM: BULWER ROUTE - PASSIN</li></ul>	7)	Type of applicat		8)	Operating Licence Number: NOTAVAILARI F
<ol> <li>Region: SISONKE</li> <li>2208812208510081145 - DONYBROOK TO PIETERMARITZBURG</li> <li>NBOUND</li> <li>FROM: DONNYBROOK, ROUTE - PASSING: (MR23), MR7, MOSES MABHIDA (EDENDALE) ROAD, LANGALIBALELE (LONGMARKET) STREET, RETIEF STREET, PIETEMARTIZ STREET, HAVELOCK STREET TO BAVERSTOCK TAXI TERMINAL-OFF PINE/HAVELOCK (KPC0037).</li> <li>OUTBOUND:</li> <li>FROM: BAVERSTOCK TAXI TERMINAL-OFF PINE/HAVELOCK (KPC0037), ROUTE - PASSING:HAVELOCK STREET, PINE STREET, MOSES MABHIDA (EDENDALE) ROAD, MR7, (MR23) TO DONYBROOK.</li> <li>2208052080510051151 DONNYBROOK</li> <li>ROUTE - PASSING: PA86, MR8,P246 TO CREIGHTON.</li> <li>OUTBOUND: FROM DONNYBROOK ROUTE - PASSING: PA86, MR8,P246 TO CREIGHTON.</li> <li>OUTBOUND: FROM UNDERBERG ROUTE - PASSING: PA86, MR8,P246 TO CREIGHTON.</li> <li>OUTBOUND: FROM: WDEBBERG ROUTE - PASSING: PA86, MR8,P246 TO CREIGHTON.</li> <li>OUTBOUND: FROM: WDEBBERG ROUTE - PASSING: PA86, MR8,P246 TO CREIGHTON.</li> <li>OUTBOUND: FROM: CENTECOW MISSION ROUTE - PASSING: D1349, D1345, P427, MR8, MR23</li> <li>OUTBOUND: FROM: EWICER COUTE - PASSING: MR23, MR8,P427, D1349, D1345, P427, MR8, MR23</li> <li>OUTBOUND: FROM: BULWER. ROUTE - PASSING: MR23, MR7, MOSES MABHIDA (EDENDALE) ROAD, ARCHIE GUMEDE (NEWPORT) ROAD, GLAE MAVEJ (MURRAY) ROAD, CB DOWNES, MARKET RO3D, GR DOWNES, GLADYS MANZI (MURRAY)ROAD, ARCHIE GUMEDE (NEWPORT) ROAD, GLAE MAVEJ (MURRAY) ROAD, CB DOWNES, MARKET ROAD, CB DOWNES, GLADYS MANZI (MURRAY)ROAD, ARCHIE GUMEDE (NEWPRT), MOSES MABE RESTRICTIONS:</li> <li>IN PINETOWN, ONLY OFF-LOADING OF PASSENGERS IS PERMITTED. THE LOADING OF PASSENGERS IN PINETOWN IS NOT PERMITTED.</li> <li>2206L02208910051150 - BULWER TO UNDERBERG OUTBOUND FROM: UNDERBERG ROUTE - PASSING: P126 TO UNDERBERG.</li> <li>OUTBOUND, FROM EULWER ROUTE - PASSING: P126, MR7 P126 TO UNDERBERG.</li> <li>OUTBOUND, FROM: UNDERBERG ROUTE - PASSING: P149, P120, P120, MR7 M723 TO BULWER.</li> <li>2206L022089110051140 - BULWER TO TLANGANANI.</li></ol>		•• ••		,	
<ul> <li>INBOUND</li> <li>FROM. DOMYDBROK. ROUTE - PASSING: (MP23). MR7. MOSES MABHIDA (EDENDALE) ROAD. LANGALIBALELE (LONGMARKET) STREET, RETIEF STREET, PITERMARTIZ STREET, HAVELOCK STREET TO BAVERSTOCK TAXI TERMINAL-OFF PINEHAVELOCK (KPC0037).</li> <li>OUTBOUND:</li> <li>FROM. BAVERSTOCK TAXI TERMINAL-OFF PINEHAVELOCK (KPC0037), ROUTE - PASSING:HAVELOCK STREET, PINE STREET, MOSES MABHIDA (EDENDALE) ROAD. MR7. (MR23) TO DONYDROOK.</li> <li>220802708070031151 - DONNYBROOK TO CREIGHTON.</li> <li>INBOUND: FROM DONHYBROOK ROUTE - PASSING: MR23, MR8, P246 TO CREIGHTON.</li> <li>OUTBOUND: FROM UNDERBERG ROUTE - PASSING: FR24, MR8, P80, MR23 TO BULWER.</li> <li>2208027009U10015: CENTECOW MISSION ROUTE - PASSING: D1349, D1345, P427, MR8, MR23</li> <li>OUTBOUND: FROM: ICOPO ROUTE - PASSING: D1349, D1345, P427, MR8, MR23</li> <li>OUTBOUND: FROM: ICOPO ROUTE - PASSING: MR23, MR23,</li></ul>		•••		,	
FROM: DONNYBROCK, ROUTE - PASSING: (MR23), MR7, MOSES MABHIDA (EDENDALE) ROAD, LANGALIBALELE (LONGMARKET) STREET, RETEIF, STREET, PITERMARITZ STREET, HAVELOCK STREET TO BAVERSTOCK TAXI TERMINAL-OFF PINE/HAVELOCK (KPC0037).           OUTBOUND:         FROM: BAVERSTOCK TAXI TERMINAL-OFF PINE/HAVELOCK (KPC0037), ROUTE - PASSING: HAVELOCK STREET, PINE STREET, MOSES MABHIDA (EDENDALE) ROAD, MR7, (MR23) TO DONNYBROCK.           12.2         22080122069100051151 - DONNYBROCK TO CREIGHTON.           NBOUND: FROM UNDERRBERG ROUTE - PASSING: MR23,MR294 TO CREIGHTON.           0UTBOUND: FROM UNDERRBERG ROUTE - PASSING: PA46, MR8,P89,MR23 TO BULWER.           12.3         2208012006110051152 - CENTECOW MISSION TO IXOPO.           NBOUND: FROM UNDERRBERG ROUTE - PASSING: PA46, MR8,P89,MR23 TO BULWER.           12.4         2208012006110051152 - CENTECOW MISSION ROUTE - PASSING: D1349, D1345, P427,MR8, MR23 TO IXOPO.           0UTBOUND: FROM: CENTECOW MISSION ROUTE - PASSING: D1349, D1345, P427,MR8, MR23 TO IXOPO.           12.4         22080120047800051147 - BULWER TO DURBAN           NBOUND FROM: BULWER, ROUTE - PASSING: D752,MR23, MR7, MOSES MABHIDA (EDENDALE) ROAD, ARCHIE GUMEDE (NEWPORT) ROAD, GLADE MARZI (MURRAY) ROAD, GE DOWNES, MARKET, N3, M13, OLD MAIN ROAD, CROMPTON ROAD, M13, N3 TO DURBAN.           0UTBOUND:         FROM: DURBAN ROUTE - PASSING: N3, MARKET ROAD, CB DOWNES, GLADYS MANZI (MURRAY)ROAD, ARCHIE GUMEDE (NEWPRT), MOSES MAB (EDENDALE) ROAD, MR7, MR23,D782 TO BULWER.           12.5         2208022028910051150 - BULWER TO UNDERBERG                   PIETOWN. ONLY OFF-LOADING OF PASSENGERS IS PE	12.1	22068T22068T00	051145 - DONNYBROOK TO PIETERMARITZBURG		
<ul> <li>STREET, PITERMARITZ STREET, HAVELOCK STREET TO BAVERSTOCK TAXI TERMINAL-OFF PINE/HAVELOCK (KPC0037).</li> <li>OUTBOUND:</li> <li>RFOM: BAVERSTOCK TAXI TERMINAL-OFF PINE/HAVELOCK (KPC0037), ROUTE - PASSING-HAVELOCK STREET, PINE STREET, MOSES MABHIDA (EDENDALE) ROAD, MR7, (MR23) TO DONNYBROOK.</li> <li>22088T22089T0051151 - DONNYBROCK RO CREIGHTON.</li> <li>OUTBOUND: FROM DONNYBROCK TO CREIGHTON.</li> <li>OUTBOUND: FROM DONNYBROCK ROUTE - PASSING: MR23, MR8, P246 TO CREIGHTON.</li> <li>OUTBOUND: FROM UNDERBERG ROUTE - PASSING: CARL, MR29, MR23 TO BULWER.</li> <li>22088T22089110051152 - CENTECOW MISSION TO IXOPO.</li> <li>INBOUND FROM: CENTECOW MISSION ROUTE - PASSING: P1349, D1345, P427, MR8, MR23 TO IXOPO.</li> <li>OUTBOUND: FROM: IXOPO ROUTE - PASSING: MR23, MR8, P427, D1349, D1345, P427, MR8, MR23 TO IXOPO.</li> <li>OUTBOUND FROM: KOPO ROUTE - PASSING: D1349, D1345, P427, MR8, MR23 TO IXOPO.</li> <li>OUTBOUND: FROM: MOVE ROUTE - PASSING: D72, MR23, MR7, MOSES MABHIDA (EDENDALE) ROAD, ARCHIE GUMEDE (NEWPORT) ROAD, GLAD MAXIY, INOAD, CB DOWINES, MARKET, N3, M13, OLD MAIN ROAD, COMPTON ROAD, M13, N3 TO DURBAN.</li> <li>OUTBOUND: FOOM: DULWER, ROUTE - PASSING: D72, MR23, MR7, MOSES MABHIDA (EDENDALE) ROAD, ARCHIE GUMEDE (NEWPORT) ROAD, GLAD MAXIY, INOAD, CB DOWINES, MARKET, N3, M13, OLD MAIN ROAD, COMPTON ROAD, M13, N3 TO DURBAN.</li> <li>OUTBOUND: FOOM BULWER, N3, MARKET ROAD, CB DOWINES, GLADYS MANZI (MURRAY)ROAD, ARCHIE GUMEDE (NEWPRT), MOSES MABHIDA (EDENDALE) ROAD, MR7, MR23, D782 TO BULWER.</li> <li>12.6 2206L022028910051150 - BULWER TO UNDERBERG IS PERMITTED. THE LOADING OF PASSENGERS IN PINETOWN IS NOT PERMITTED.</li> <li>12.6 2206L022028910051148 - BULWER TO UNDERBERG IS PERMITTED. THE LOADING OF PASSENGERS IN PINETOWN IS NOT PERMITTED.</li> <li>12.6 2206L02202810051148 - BULWER TO HLANGANANI.</li> <li>NEOUND FROM: BULWER ROUTE - PASSING: P126, MR7 TO BULWER.</li> <li>12.6 2206L022089110051148 - BULWER TO HLANGANANI.</li></ul>		INBOUND			
<ul> <li>FROM: BAVERSTOCK TAXI TERMINAL-OFF PINE/HAVELOCK (KPC0037), ROUTE - PASSING:HAVELOCK STREET, PINE STREET, MOSES MABHIDA (EDENDALE) ROAD, MR7, (MR23) TO DONNYBROOK.</li> <li>12.2 220851220891005115 - DONNYBROOK TO CREIGHTON.</li> <li>INBOUND: FROM INDEFRERG ROUTE - PASSING: MR23, MR8, P246 TO CREIGHTON.</li> <li>OUTBOUND: FROM INDEFRERG ROUTE - PASSING: P246, MR8, P246 TO CREIGHTON.</li> <li>22086122089110051152 - CENTECOW MISSION TO IXOPO.</li> <li>INBOUND FROM: CENTECOW MISSION ROUTE - PASSING: D1349, D1345, P427, MR8, MR23 TO IXOPO.</li> <li>OUTBOUND: FROM INDEFRERG</li> <li>22086122089110051152 - CENTECOW MISSION TO IXOPO.</li> <li>INBOUND FROM: CENTECOW MISSION ROUTE - PASSING: MR23, MR8, P427, D1345, D1349 TO CENTOCOW MISSION</li> <li>220861201004R00051147 - BULWER TO DURBAN</li> <li>INBOUND FROM: BULWER, ROUTE - PASSING: D782, MR23, MR7, MOSES MABHIDA (EDENDALE) ROAD, ARCHIE GUMEDE (NEWPORT) ROAD, GLAD MAN2( MURRAY) ROAD, GB DOWINES, MARKET ROAD, CB DOWINES, GLADYS MANZI (MURRAY)ROAD, ARCHIE GUMEDE (NEWPORT) ROAD, GLAD MAN2( MURRAY) ROAD, GB DOWINES, MARKET ROAD, CB DOWINES, GLADYS MANZI (MURRAY)ROAD, ARCHIE GUMEDE (NEWPORT), MOSES MAB (EDENDALE) ROAD, MR7, MR23, D782 TO BULWER.</li> <li>12.6 2206L022028910051150 - BULWER TO UNDERBERG SI S PERMITTED. THE LOADING OF PASSENGERS IN PINETOWN IS NOT PERMITTED.</li> <li>12.6 2206L0220289110051148 - BULWER TO HUDERBERGS.</li> <li>OUTBOUND FROM: BULWER ROUTE - PASSING: M7, P126 TO UNDERBERG.</li> <li>OUTBOUND FROM: BULWER ROUTE - PASSING: P126, MR7, P128, TO BULWER.</li> <li>12.6 2206L0220289110051148 - BULWER TO HLANGANANI.</li> <li>NEOLUND FROM BULWER ROUTE - PASSING: P126, MR7, P128 TO BULWER.</li> <li>12.7 2206L0220289110051149 - BULWER TO HLANGANANI.</li> <li>NEOLUND: FROM BULWER ROUTE - PASSING: MR7, P120, D120, MR7, MR23 TO BULWER.</li> <li>12.7 2206L0220289110051149 - BULWER TO IXOPO.</li> <li>NEOLUND FROM: HUDREREGG MR7, MR23 TO BULWER.</li> <li>12.7 2206L0220289110051149 - BULWER TO IXOPO.</li> <li>NEOLUND: FROM BULWER ROUTE - PASSING: MR7, MR2</li></ul>					
(EDENDALE) ROAD, MR7, (MR23) TO DONNYBROOK.         12.2       22068722068700051151 - DONNYBROOK TO CREIGHTON.         NBROUND, FROM DONNYBROOK       ROUTE - PASSING: MR23, MR8,P246 TO CREIGHTON.         OUTE - PASSING: MR23, MR8,P246 TO CREIGHTON.       OUTE - PASSING: MR23, MR8,P246 TO CREIGHTON.         0UTE - PASSING: Z2068722069U10051152 - CENTECOW MISSION TO IXOPO.       INBOUND FROM: CENTECOW MISSION ROUTE - PASSING: D1349, D1345, P427,MR8, MR23         12.3       22068722069U10051152 - CENTECOW MISSION ROUTE - PASSING: D1349, D1345, P427,MR8, MR23       OUTBOUND: FROM: IXOPO ROUTE - PASSING: MR23, MR8,P427,D1345,D1349         12.4       2206L201004700051147 - BULWER TO DURBAN       INBOUND FROM: BULWER, ROUTE - PASSING: D782,MR23, MR7, MOSES MABHIDA (EDENDALE) ROAD, ARCHIE GUMEDE (NEWPORT) ROAD, GLAD MANZI (MURRAY) ROAD, CB DOWNES, MARKET, N3, M13, OLD MAIN ROAD, CROMPTON ROAD, M13, N3 TO DURBAN.         0UTBOUND:       FROM: DURBAN ROUTE - PASSING: N3, MARKET ROAD, CB DOWNES, GLADYS MANZI (MURRAY)ROAD, ARCHIE GUMEDE (NEWPRT), MOSES MAE (EDENDALE) ROAD, MR7, MR23,D782 TO BULWER.         12.6       2206L22028910051160 - BULWER TO UNDERBERG       IN PINETOWN, ONLY OFF-LOADING OF PASSENGERS IS PERMITTED. THE LOADING OF PASSENGERS IN PINETOWN IS NOT PERMITTED.         12.6       2206L0220289110051148 - BULWER TO UNDERBERG       OUTBOUND FROM: BULWER ROUTE - PASSING: M12, P126 TO UNDERBERG.         0UTBOUND FROM: BULWER ROUTE - PASSING: P126,MR7 TO BULWER.       2206L022089110051148 - BULWER TO INDPO.       INBOUND FROM HLANGANANI.         0UTBOUND FROM BULWER ROUT		OUTBOUND:			
<ul> <li>12.2 22088T22088T00051151 - DONNYBROCK TO CREIGHTON. INBOUND: FROM DONNYBROCK ROUTE - PASSING: M23,MR8,P246 TO CREIGHTON. OUTBOUND: FROM UNDERBERG ROUTE - PASSING: M23,MR8,P246 TO CREIGHTON.</li> <li>12.3 22088T22089U10051152 - CENTECOW MISSION TO IXOPO.</li> <li>INBOUND FROM: CENTECOW MISSION ROUTE - PASSING: D1349, D1345, P427,MR8, MR23 TO IXOPO.</li> <li>OUTBOUND: FROM: IXOPO ROUTE - PASSING: M23, MR8,P427,D1345,D1349, D1345, P427,MR8, MR23 TO ECNTOCOW MISSION.</li> <li>12.4 2206U21004R00051147 - BULWER TO DURBAN</li> <li>INBOUND FROM: BULWER, ROUTE - PASSING: D782,MR23, MR7, MOSES MABHIDA (EDENDALE) ROAD, ARCHIE GUMEDE (NEWPORT) ROAD, GLAD MANZI (MURRAY) ROAD, CB DOWNES, MARKET, N3, M13, OLD MAIN ROAD, CROMPTON ROAD, M13, N3 TO DURBAN.</li> <li>OUTBOUND:</li> <li>FROM: DURBAN ROUTE - PASSING: N3, MARKET ROAD, CB DOWNES, GLADYS MANZI (MURRAY)ROAD, ARCHIE GUMEDE (NEWPRT), MOSES MAE (EDENDALE) ROAD, MR7, MR23,D782 TO BULWER.</li> <li>RESTRICTIONS:</li> <li>IN PINETOWN. ONLY OFF-LOADING OF PASSENGERS IS PERMITTED. THE LOADING OF PASSENGERS IN PINETOWN IS NOT PERMITTED.</li> <li>12.5 2206L022028910051148 - BULWER TO UNDERBERG</li> <li>INBOUND FROM: UNDERBERG ROUTE - PASSING: M12, P126 TO UNDERBERG.</li> <li>OUTBOUND FROM: UNDERBERG ROUTE - PASSING: P126,MR7 TO BULWER.</li> <li>12.6 2206L022028910051148 - BULWER TO HLANGANANI.</li> <li>INBOUND FROM: UNDERBERG ROUTE - PASSING: P126,MR7 TO BULWER.</li> <li>12.6 2206L022028910051148 - BULWER TO HLANGANANI.</li> <li>INBOUND FROM: HUARGANANI ROUTE - M23,MR7, D1220, MR7, P119,D1208, RETURN P419, D1208,TO HLANGANANI.</li> <li>OUTBOUND: FROM HLANGANANI ROUTE - PASSING: MR7, MR23 TO BULWER.</li> <li>12.7 2206L022089110051149 - BULWER TO IXPO.</li> <li>INBOUND FROM: BULWER ROUTE - PASSING: MR7,MR23 TO BULWER.</li> <li>12.7 2206L022089110051149 - BULWER TO IXPO.</li> <li>INBOUND FROM: HLANGANANI ROUTE - PASSING: MR7, MR23 TO IXOPO.</li> <li>INBOUND FROM: HUANGANANI ROUTE - PASSING: MR7, MR23 TO IXOPO.</li> <li>INBOUND FROM: IXOPO ROUTE - PASSING: MR7, MR23 TO IXOPO</li></ul>				), ROUTE - PA	SSING:HAVELOCK STREET, PINE STREET, MOSES MABHIDA
<ul> <li>ROUTE - PASSING: MR23,MR8,P246 TO CREIGHTON.</li> <li>OUTBOUND: FROM UNDERBERG ROUTE - PASSING: P246, MR8,P89,MR23 TO BULWER.</li> <li>12.3 22068T22069U10051152 - CENTECOW MISSION TO IXOPO.</li> <li>INBOUND FROM: CENTECOW MISSION ROUTE - PASSING: D1349, D1345, P427,MR8, MR23 TO CENTCOCW MISSION.</li> <li>OUTBOUND: FROM: IXOPO ROUTE - PASSING: MR23, MR8,P427,D1345,D1349 TO CENTCOCW MISSION.</li> <li>12.4 2206L022004000051147 - BULWER TO DURBAN</li> <li>INBOUND FROM: BULWER, ROUTE - PASSING: D782,MR23, MR7, MOSES MABHIDA (EDENDALE) ROAD, ARCHIE GUMEDE (NEWPORT) ROAD, GLAE MANZI (MURRAY) ROAD, GB DOWNES, MARKET, N3, M13, OLD MAIN ROAD, CROMPTON ROAD, M13, N3 TO DURBAN.</li> <li>OUTBOUND: FROM: DURBAN ROUTE - PASSING: N3, MARKET ROAD, CB DOWNES, GLADYS MANZI (MURRAY)ROAD, ARCHIE GUMEDE (NEWPRT), MOSES MABE (EDENDALE) ROAD, MR7, MR23,D782 TO BULWER.</li> <li>RESTRICTIONS:</li> <li>IN PINETOWN, ONLY OFF-LOADING OF PASSENGERS IS PERMITTED. THE LOADING OF PASSENGERS IN PINETOWN IS NOT PERMITTED.</li> <li>12.5 2206L022028910051150 - BULWER TO UNDERBERG</li> <li>INBOUND FROM: UNDERBERG ROUTE - PASSING: P126,MR7 TO BULWER.</li> <li>12.6 2206L022028910051148 - BULWER TO HLANGANANI.</li> <li>INBOUND FROM: UNDERBERG ROUTE - PASSING: P126,MR7 TO BULWER.</li> <li>12.6 2206L022088110051148 - BULWER TO HLANGANANI.</li> <li>INBOUND: FROM HLANGANANI.</li> <li>OUTE: OND: HOM HANGANANI.</li> <li>OUTE: OND HLANGANANI.</li> <li>OUTE: MR23, MR7 D1220, RETURN P419, D1208, TO HLANGANANI.</li> <li>OUTE: OUND: FROM HLANGANANI.</li> <li>OUTE: MR23, MR7 D1220, RETURN P419, D1208, TO HLANGANANI.</li> <li>OUTE: OUND: FROM HLANGANANI.</li> <li>OUTE: MR23, MR7 D1220, RETURN P419, MR7, MR23 TO BULWER.</li> <li>12.7 2206L022089110051149 - BULWER TO IXOPO.</li> <li>INBOUND FROM: SULWER ROUTE - PASSING: MR7, MR23 TO IXOPO.</li> <li>OU</li></ul>	12.2	, ,			
ROUTE - PASSING: P246, MR8,P89,MR23 TO BULWER.         12.3       22068122069U10051152 - CENTECOW MISSION TO IXOPO.         INBOUND FROM: CENTECOW MISSION ROUTE - PASSING: D1349, D1345, P427,MR8, MR23 TO IXOPO.       OUTBOUND FROM: IXOPO ROUTE - PASSING: MR23, MR8,P427,D1345,D1349 TO CENTOCOW MISSION.         12.4       2206L021004R00051147 - BULWER TO DURBAN       INBOUND FROM: BULWER, ROUTE - PASSING: D782,MR23, MR7, MOSES MABHIDA (EDENDALE) ROAD, ARCHIE GUMEDE (NEWPORT) ROAD, GLAD MANZI (MURRAY) ROAD, CB DOWNES, MARKET, N3, M13, OLD MAIN ROAD, CROMPTON ROAD, M13, N3 TO DURBAN.         OUTBOUND:       FROM: DURBAN ROUTE - PASSING: N3, MARKET ROAD, CB DOWNES, GLADYS MANZI (MURRAY)ROAD, ARCHIE GUMEDE (NEWPORT), MOSES MAE (EDENDALE) ROAD, MR7, MR23,D782 TO BULWER.         RESTRICTIONS:       IN PINETOWN, ONLY OFF-LOADING OF PASSENGERS IS PERMITTED. THE LOADING OF PASSENGERS IN PINETOWN IS NOT PERMITTED.         12.5       2206L022028910051150 - BULWER TO UNDERBERG INBOUND FROM: UNDERBERG ROUTE - PASSING: M7,P126 TO UNDERBERG.         OUTBOUND FROM: UNDERBERG ROUTE - PASSING: P126,MR7 TO BULWER.       12.6         12.6       2206L022028910051148 - BULWER TO HLANGANANI.         INBOUND: FROM BULWER ROUTE - PASSING: MR7,P126 TO UNDERBERG.       0UTBOUND FROM: UNDERBERG ROUTE - PASSING: P126,MR7 TO BULWER.         12.6       2206L022028910051148 - BULWER TO HLANGANANI.       0UTBOUND: FROM BULWER ROUTE - PASSING: MR7,P120, NR7,MR23 TO BULWER.         12.7       2206L022069110051149 - BULWER TO IXOPO.       INBOUND FROM: BULWER ROUTE - PASSING: MR7, MR23 TO BULWER.					
<ul> <li>12.3 22068722069U10051152 - CENTECOW MISSION TO IXOPO.</li> <li>INBOUND FROM: CENTECOW MISSION ROUTE - PASSING: D1349, D1345, P427,MR8, MR23 TO IXOPO.</li> <li>OUTBOUND: FROM: IXOPO ROUTE - PASSING: MR23, MR8,P427,D1345,D1349 TO CENTOCOW MISSION.</li> <li>12.4 2206L021004R00051147 - BULWER TO DURBAN</li> <li>INBOUND FROM: BULWER, ROUTE - PASSING: D782,MR23, MR7, MOSES MABHIDA (EDENDALE) ROAD, ARCHIE GUMEDE (NEWPORT) ROAD, GLAE MANZI (MURRAY) ROAD, CB DOWNES, MARKET, N3, M13, OLD MAIN ROAD, CROMPTON ROAD, M13, N3 TO DURBAN.</li> <li>OUTBOUND:</li> <li>FROM: DURBAN ROUTE - PASSING: N3, MARKET ROAD, CB DOWNES, GLADYS MANZI (MURRAY)ROAD, ARCHIE GUMEDE (NEWPRT), MOSES MAE (EDENDALE) ROAD, MR7, MR23,D782 TO BULWER.</li> <li>RESTRICTIONS:</li> <li>IN PINETOWN, ONLY OFF-LOADING OF PASSENGERS IS PERMITTED. THE LOADING OF PASSENGERS IN PINETOWN IS NOT PERMITTED.</li> <li>12.5 2206L02202B910051150 - BULWER TO UNDERBERG</li> <li>INBOUND FROM: BULWER ROUTE - PASSING: MR7,P126 TO UNDERBERG.</li> <li>OUTBOUND FROM: UNDERBERG ROUTE - PASSING: P126,MR7 TO BULWER.</li> <li>12.6 2206L02202B9110051148 - BULWER TO HLANGANANI.</li> <li>INBOUND FROM BULWER ROUTE - PASSING: P126,MR7 TO BULWER.</li> <li>12.6 2206L02202089110051148 - BULWER TO HLANGANANI.</li> <li>INBOUND: FROM BULWER TO HLANGANANI.</li> <li>INBOUND: FROM BULWER TO HLANGANANI.</li> <li>INBOUND: FROM HLANGANANI.</li> <li>INBOUND FROM: BULWER TO IX20, MR7, MR23 TO BULWER.</li> <li>12.7 206L022069110051149 - BULWER TO IX20, MR7, MR23 TO IXOPO.</li> <li>INBOUND FROM: BULWER ROUTE - PASSING: MR7, MR23 TO IXOPO.</li> <li>INBOUND FROM: BULWER ROUTE - PASSING: MR7, MR23 TO IXOPO.</li> <li>INBOUND FROM: BULWER ROUTE - PASSING: MR23, MR7 TO BULWER.</li> </ul>					
<ul> <li>TO IXOPO.</li> <li>OUTBOUND: FROM: IXOPO ROUTE - PASSING: MR23, MR8,P427,D1345,D1349</li> <li>TO CENTOCOW MISSION.</li> <li>12.4 2206L021004R00051147 - BULWER TO DURBAN</li> <li>INBOUND FROM: BULWER, ROUTE - PASSING: D782,MR23, MR7, MOSES MABHIDA (EDENDALE) ROAD, ARCHIE GUMEDE (NEWPORT) ROAD, GLAD MAX2I (MURRAY) ROAD, CB DOWNES, MARKET, N3, M13, OLD MAIN ROAD, CROMPTON ROAD, M13, N3 TO DURBAN.</li> <li>OUTBOUND:</li> <li>FROM: DURBAN ROUTE - PASSING: N3, MARKET ROAD, CB DOWNES, GLADYS MANZI (MURRAY)ROAD, ARCHIE GUMEDE (NEWPRT), MOSES MAE (EDENDALE) ROAD, MR7, MR23,D782 TO BULWER.</li> <li>RESTRICTIONS:</li> <li>IN PINETOWN, ONLY OFF-LOADING OF PASSENGERS IS PERMITTED. THE LOADING OF PASSENGERS IN PINETOWN IS NOT PERMITTED.</li> <li>2206L02202910051150 - BULWER TO UNDERBERG</li> <li>OUTBOUND FROM: BULWER ROUTE - PASSING: MR7,P126 TO UNDERBERG.</li> <li>OUTBOUND FROM: UNDERBERG ROUTE - PASSING: MR7,P126 TO UNDERBERG.</li> <li>OUTBOUND FROM: UNDERBERG ROUTE - PASSING: P126,MR7 TO BULWER.</li> <li>12.6 2206L022068110051148 - BULWER TO HLANGANANI.</li> <li>INBOUND: FROM BULWER</li> <li>ROUTE: MR23, MR7, P419,D1208, RETURN P419, D1208,TO HLANGANANI.</li> <li>OUTE: MASSING: P419, MR7 D1220,RETURN P419, D1208,TO HLANGANANI.</li> <li>OUTBOUND: FROM HLANGANANI</li> <li>ROUTE: PASSING: P129, MR7, MR23 TO BULWER.</li> <li>12.7 2206L022069U10051149 - BULWER TO IXOPO.</li> <li>INBOUND FROM: BULWER ROUTE - PASSING: MR7, MR23 TO BULWER.</li> </ul>	12.3				
<ul> <li>TO CENTOCOW MISSION.</li> <li>2206L021004R00051147 - BULWER TO DURBAN</li> <li>INBOUND FROM: BULWER, ROUTE - PASSING: D782,MR23, MR7, MOSES MABHIDA (EDENDALE) ROAD, ARCHIE GUMEDE (NEWPORT) ROAD, GLAE MANZI (MURRAY) ROAD, CB DOWNES, MARKET, N3, M13, OLD MAIN ROAD, CROMPTON ROAD, M13, N3 TO DURBAN.</li> <li>OUTBOUND:</li> <li>FROM: DURBAN ROUTE - PASSING: N3, MARKET ROAD, CB DOWNES, GLADYS MANZI (MURRAY)ROAD, ARCHIE GUMEDE (NEWPRT), MOSES MAE (EDENDALE) ROAD, MR7, MR23,D782 TO BULWER.</li> <li>RESTRICTIONS:</li> <li>IN PINETOWN, ONLY OFF-LOADING OF PASSENGERS IS PERMITTED. THE LOADING OF PASSENGERS IN PINETOWN IS NOT PERMITTED.</li> <li>2206L02202B910051150 - BULWER TO UNDERBERG</li> <li>INBOUND FROM: BULWER ROUTE - PASSING: MR7.P126 TO UNDERBERG.</li> <li>OUTBOUND FROM: UNDERBERG ROUTE - PASSING: P126,MR7 TO BULWER.</li> <li>2206L022088T10051148 - BULWER TO HLANGANANI.</li> <li>INBOUND: FROM BULWER</li> <li>INBOUND: FROM BULWER TO HLANGANANI.</li> <li>OUTBOUND: FROM HLANGANANI</li> <li>OUTBOUND: FROM HLANGANANI</li> <li>OUTBOUND: FROM HLANGANANI</li> <li>OUTBOUND FROM: BULWER ROUTE - PASSING: MR7, MR23 TO BULWER.</li> <li>2206L022089U10051149 - BULWER TO IXOPO.</li> <li>INBOUND FROM: BULWER ROUTE - PASSING: MR7, MR23 TO IXOPO.</li> <li>OUTBOUND FROM: IXOPO ROUTE - PASSING: MR23,MR7 TO BULWER.</li> </ul>			: CENTECOW MISSION ROUTE - PASSING: D1349, D13	45, P427,MR8,	MR23
<ul> <li>INBOUND FROM: BULWER, ROUTE - PASSING: D782,MR23, MR7, MOSES MABHIDA (EDENDALE) ROAD, ARCHIE GUMEDE (NEWPORT) ROAD, GLAE MANZI (MURRAY) ROAD, CB DOWNES, MARKET, N3, M13, OLD MAIN ROAD, CROMPTON ROAD, M13, N3 TO DURBAN.</li> <li>OUTBOUND:</li> <li>FROM: DURBAN ROUTE - PASSING: N3, MARKET ROAD, CB DOWNES, GLADYS MANZI (MURRAY)ROAD, ARCHIE GUMEDE (NEWPRT), MOSES MAE (EDENDALE) ROAD, MR7, MR23,D782 TO BULWER.</li> <li>RESTRICTIONS:</li> <li>IN PINETOWN, ONLY OFF-LOADING OF PASSENGERS IS PERMITTED. THE LOADING OF PASSENGERS IN PINETOWN IS NOT PERMITTED.</li> <li>12.5 2206L02202B910051150 - BULWER TO UNDERBERG</li> <li>INBOUND FROM: BULWER ROUTE - PASSING: MR7.P126 TO UNDERBERG.</li> <li>OUTBOUND FROM: BULWER ROUTE - PASSING: P126,MR7 TO BULWER.</li> <li>12.6 2206L022068110051148 - BULWER TO HLANGANANI.</li> <li>INBOUND: FROM BULWER</li> <li>ROUTE: MR23, MR7, D1220, MR7, P419, D1208, RETURN P419, D1208, TO HLANGANANI.</li> <li>OUTBOUND: FROM HLANGANANI</li> <li>ROUTE: FROM HLANGANANI</li> <li>ROUTE - PASSING: P419, MR7 D1220, RETURN P419, D1208, TO BULWER.</li> <li>12.7 2206L022069U10051149 - BULWER TO IXOPO.</li> <li>INBOUND FROM: BULWER ROUTE - PASSING: MR7, MR23 TO IXOPO.</li> <li>OUTBOUND FROM: BULWER ROUTE - PASSING: MR7, MR23 TO IXOPO.</li> <li>OUTBOUND FROM: IXOPO ROUTE - PASSING: MR7, MR23 TO BULWER.</li> </ul>				i,D1349	
<ul> <li>MANZI (MURRAY) ROAD, CB DOWNES, MARKET, N3, M13, OLD MAIN ROAD, CROMPTON ROAD, M13, N3 TO DURBAN.</li> <li>OUTBOUND:</li> <li>FROM: DURBAN ROUTE - PASSING: N3, MARKET ROAD, CB DOWNES, GLADYS MANZI (MURRAY)ROAD, ARCHIE GUMEDE (NEWPRT), MOSES MAE (EDENDALE) ROAD, MR7, MR23,D782 TO BULWER.</li> <li>RESTRICTIONS:</li> <li>IN PINETOWN, ONLY OFF-LOADING OF PASSENGERS IS PERMITTED. THE LOADING OF PASSENGERS IN PINETOWN IS NOT PERMITTED.</li> <li>12.5 2206L02202B910051150 - BULWER TO UNDERBERG</li> <li>INBOUND FROM: BULWER ROUTE - PASSING: MR7.P126 TO UNDERBERG.</li> <li>OUTBOUND FROM: UNDERBERG ROUTE - PASSING: P126,MR7 TO BULWER.</li> <li>12.6 2206L022068110051148 - BULWER TO HLANGANANI.</li> <li>INBOUND: FROM BULWER</li> <li>ROUTE: MR23, MR7, D1220, MR7, P419,D1208, RETURN P419, D1208, TO HLANGANANI.</li> <li>OUTBOUND: FROM HLANGANANI ROUTE - PASSING: MR7,MR23 TO BULWER.</li> <li>12.7 2206L022069J10051149 - BULWER TO IXOPO.</li> <li>OUTBOUND FROM: BULWER ROUTE - PASSING: MR7, MR23 TO IXOPO.</li> <li>OUTBOUND FROM: BULWER ROUTE - PASSING: MR7, MR23 TO IXOPO.</li> <li>OUTBOUND FROM: IXOPO ROUTE - PASSING: MR7, MR23, MR7 TO BULWER.</li> </ul>	12.4	2206L021004R00	051147 - BULWER TO DURBAN		
<ul> <li>FROM: DURBAN ROUTE - PASSING: N3, MARKET ROAD, CB DOWNES, GLADYS MANZI (MURRAY)ROAD, ARCHIE GUMEDE (NEWPRT), MOSES MAE (EDENDALE) ROAD, MR7, MR23,D782 TO BULWER.</li> <li>RESTRICTIONS:</li> <li>IN PINETOWN, ONLY OFF-LOADING OF PASSENGERS IS PERMITTED. THE LOADING OF PASSENGERS IN PINETOWN IS NOT PERMITTED.</li> <li>2206L02202B910051150 - BULWER TO UNDERBERG</li> <li>INBOUND FROM: BULWER ROUTE - PASSING: MR7.P126 TO UNDERBERG.</li> <li>OUTBOUND FROM: UNDERBERG ROUTE - PASSING: P126,MR7 TO BULWER.</li> <li>2206L022068110051148 - BULWER TO HLANGANANI.</li> <li>INBOUND: FROM BULWER ROUTE: MR23, MR7, P419,D1208, RETURN P419, D1208,TO HLANGANANI.</li> <li>OUTBOUND: FROM HLANGANANI ROUTE - PASSING: P419, MR7 D1220,RETURN D1220, MR7,MR23 TO BULWER.</li> <li>2206L0220609110051149 - BULWER TO IXOPO.</li> <li>INBOUND FROM: BULWER ROUTE - PASSING: MR7, MR23 TO IXOPO.</li> <li>OUTBOUND FROM: IXOPO ROUTE - PASSING: MR23,MR7 TO BULWER.</li> </ul>					
<ul> <li>(EDENDALE) ROAD, MR7, MR23,D782 TO BULWER.</li> <li>RESTRICTIONS:</li> <li>IN PINETOWN, ONLY OFF-LOADING OF PASSENGERS IS PERMITTED. THE LOADING OF PASSENGERS IN PINETOWN IS NOT PERMITTED.</li> <li>2206L02202B910051150 - BULWER TO UNDERBERG</li> <li>INBOUND FROM: BULWER ROUTE - PASSING: MR7.P126 TO UNDERBERG.</li> <li>OUTBOUND FROM: UNDERBERG ROUTE - PASSING: P126,MR7 TO BULWER.</li> <li>2206L022068T10051148 - BULWER TO HLANGANANI.</li> <li>INBOUND: FROM BULWER</li> <li>ROUTE: MR23, MR7, P419,D1208, RETURN P419, D1208,TO HLANGANANI.</li> <li>OUTBOUND: FROM HLANGANANI</li> <li>ROUTE: MR23, MR7, D1220, MR7, P419,D120, MR7,MR23 TO BULWER.</li> <li>12.7</li> <li>2206L022069U10051149 - BULWER TO IXOPO.</li> <li>INBOUND FROM: BULWER ROUTE - PASSING: MR7, MR23 TO IXOPO.</li> <li>OUTBOUND FROM: IXOPO ROUTE - PASSING: MR7, MR23 TO BULWER.</li> </ul>		OUTBOUND:			
IN PINETOWN, ONLY OFF-LOADING OF PASSENGERS IS PERMITTED. THE LOADING OF PASSENGERS IN PINETOWN IS NOT PERMITTED.         12.5       2206L02202B910051150 - BULWER TO UNDERBERG         INBOUND FROM: BULWER ROUTE - PASSING: MR7.P126 TO UNDERBERG.       OUTBOUND FROM: UNDERBERG ROUTE - PASSING: P126,MR7 TO BULWER.         12.6       2206L022068T10051148 - BULWER TO HLANGANANI.       INBOUND: FROM BULWER         ROUTE: MR23, MR7, D1220, MR7, P419,D1208, RETURN P419, D1208,TO HLANGANANI.       OUTBOUND: FROM HLANGANANI         QUTE - PASSING: P419, MR7 D1220, RETURN D1220, MR7,MR23 TO BULWER.       OUTBOUND: FROM HLANGANANI         12.7       2206L022069U10051149 - BULWER TO IXOPO.         INBOUND FROM: BULWER ROUTE - PASSING: MR7, MR23 TO IXOPO.       OUTBOUND FROM: IXOPO ROUTE - PASSING: MR7, MR23 TO IXOPO.				, GLADYS MAN	IZI (MURRAY)ROAD, ARCHIE GUMEDE (NEWPRT), MOSES MABHIDA
<ul> <li>12.5 2206L02202B910051150 - BULWER TO UNDERBERG</li> <li>INBOUND FROM: BULWER ROUTE - PASSING: MR7.P126 TO UNDERBERG.</li> <li>OUTBOUND FROM: UNDERBERG ROUTE - PASSING: P126,MR7 TO BULWER.</li> <li>12.6 2206L022068T10051148 - BULWER TO HLANGANANI.</li> <li>INBOUND: FROM BULWER</li> <li>ROUTE: MR23, MR7, D1220, MR7, P419,D1208, RETURN P419, D1208, TO HLANGANANI.</li> <li>OUTBOUND: FROM HLANGANANI</li> <li>ROUTE - PASSING: P419, MR7 D1220, RETURN D1220, MR7,MR23 TO BULWER.</li> <li>12.7 2206L022069U10051149 - BULWER TO IXOPO.</li> <li>INBOUND FROM: BULWER ROUTE - PASSING: MR7, MR23 TO IXOPO.</li> <li>OUTBOUND FROM: IXOPO ROUTE - PASSING: MR7, MR23 TO BULWER.</li> </ul>		RESTRICTIONS:			
INBOUND FROM: BULWER ROUTE - PASSING: MR7.P126 TO UNDERBERG. OUTBOUND FROM: UNDERBERG ROUTE - PASSING: P126,MR7 TO BULWER. 12.6 2206L022068T10051148 - BULWER TO HLANGANANI. INBOUND: FROM BULWER ROUTE: MR23, MR7, D1220, MR7, P419,D1208, RETURN P419, D1208,TO HLANGANANI. OUTBOUND: FROM HLANGANANI ROUTE - PASSING: P419, MR7 D1220,RETURN D1220, MR7,MR23 TO BULWER. 12.7 2206L022069U10051149 - BULWER TO IXOPO. INBOUND FROM: BULWER ROUTE - PASSING: MR7, MR23 TO IXOPO. OUTBOUND FROM: IXOPO ROUTE - PASSING: MR7, MR23 TO BULWER.		-		THE LOADING	OF PASSENGERS IN PINETOWN IS NOT PERMITTED.
OUTBOUND FROM: UNDERBERG ROUTE - PASSING: P126,MR7 TO BULWER.         12.6       2206L022068T10051148 - BULWER TO HLANGANANI.         INBOUND: FROM BULWER         ROUTE: MR23, MR7, D1220, MR7, P419,D1208, RETURN P419, D1208,TO HLANGANANI.         OUTBOUND: FROM HLANGANANI         ROUTE - PASSING: P419, MR7 D1220, RETURN D1220, MR7,MR23 TO BULWER.         12.7       2206L022069U10051149 - BULWER TO IXOPO.         INBOUND FROM: BULWER ROUTE - PASSING: MR7, MR23 TO IXOPO.       OUTBOUND FROM: IXOPO ROUTE - PASSING: MR7, MR23 TO BULWER.	12.5				
<ul> <li>12.6 2206L022068T10051148 - BULWER TO HLANGANANI.</li> <li>INBOUND: FROM BULWER ROUTE: MR23, MR7, D1220, MR7, P419,D1208, RETURN P419, D1208, TO HLANGANANI.</li> <li>OUTBOUND: FROM HLANGANANI ROUTE - PASSING: P419, MR7 D1220, RETURN D1220, MR7,MR23 TO BULWER.</li> <li>12.7 2206L022069U10051149 - BULWER TO IXOPO.</li> <li>INBOUND FROM: BULWER ROUTE - PASSING: MR7, MR23 TO IXOPO.</li> <li>OUTBOUND FROM: IXOPO ROUTE - PASSING: MR7, MR23 TO BULWER.</li> </ul>					
INBOUND: FROM BULWER ROUTE: MR23, MR7, D1220, MR7, P419,D1208, RETURN P419, D1208, TO HLANGANANI. OUTBOUND: FROM HLANGANANI ROUTE - PASSING: P419, MR7 D1220,RETURN D1220, MR7,MR23 TO BULWER. 12.7 2206L022069U10051149 - BULWER TO IXOPO. INBOUND FROM: BULWER ROUTE - PASSING: MR7, MR23 TO IXOPO. OUTBOUND FROM: IXOPO ROUTE - PASSING: MR23,MR7 TO BULWER.	40.0		-	LWER.	
ROUTE: MR23, MR7, D1220, MR7, P419, D1208, RETURN P419, D1208, TO HLANGANANI. OUTBOUND: FROM HLANGANANI ROUTE - PASSING: P419, MR7 D1220, RETURN D1220, MR7, MR23 TO BULWER. 12.7 2206L022069U10051149 - BULWER TO IXOPO. INBOUND FROM: BULWER ROUTE - PASSING: MR7, MR23 TO IXOPO. OUTBOUND FROM: IXOPO ROUTE - PASSING: MR73, MR7 TO BULWER.	12.0				
ROUTE - PASSING: P419, MR7 D1220, RETURN D1220, MR7, MR23 TO BULWER.         12.7       2206L022069U10051149 - BULWER TO IXOPO.         INBOUND FROM: BULWER ROUTE - PASSING: MR7, MR23 TO IXOPO.       OUTBOUND FROM: IXOPO ROUTE - PASSING: MR7, MR23 TO BULWER.		ROUTE: MR23, N	IR7, D1220, MR7, P419,D1208, RETURN P419, D1208,TC	) HLANGANAN	п.
INBOUND FROM: BULWER ROUTE - PASSING: MR7, MR23 TO IXOPO. OUTBOUND FROM: IXOPO ROUTE - PASSING: MR23,MR7 TO BULWER.				ULWER.	
OUTBOUND FROM: IXOPO ROUTE - PASSING: MR23,MR7 TO BULWER.	12.7	2206L022069U10	051149 - BULWER TO IXOPO.		
		INBOUND FROM	: BULWER ROUTE - PASSING: MR7, MR23 TO IXOPO.		
		OUTBOUND FRO	DM: IXOPO ROUTE - PASSING: MR23,MR7 TO BULWER		
12.8 2205C2100H310051146 - CENTECOW TO PIETEMARTIZBURG.	12.8	2206SC2100H31	0051146 - CENTECOW TO PIETEMARITZBURG.		
INBOUND: FROM CENTECOW MISSION. ROUTE - PASSING: (D1349, D1345, P427, P422), MR7 MOSES MABHIDA (EDENDALE)ROAD,LANGALIBALELE (LONGMARKET) STREET, RETIEF STREET,PIETERMARITZ STREET,HAVELOCK STREET TO (DESTINATION): BAVERSTOCK TAXI TERMINAL- OFF PINE/HAVELOCK (KPC0037).		ROUTE - PASSIN	IG: (D1349, D1345, P427, P422), MR7 MOSES MABHIDA		
OUTBOUND: FROM BAVERSTOCK TAXI TERMINAL-OFF PINE/HAVELOCK (KPC0037). ROUTE - PASSING: HAVELOCK STREET,PINE STREET, MOSES MABHIDA (EDENDALE) ROAD, MR7, (P422, P427, D1345, D1349) TO CENTECOW MIS		OUTBOUND: FR	OM BAVERSTOCK TAXI TERMINAL-OFF PINE/HAVELOO	CK (KPC0037).	

		<b>transport</b> Department: Transport Province of KwaZulu-Natal		GAZETTE LGKZNG39-2020-JAN REGION: ALL
1)	Application Num	nber: APP0120716	2)	Gazette Number: LGKZNG39-2020-JAN
3)	Applicant: PM M ID NO. 74030655 Association: NO	90084	4)	Applicant Address: 19 WEST STREET PIETERMARIZBURG 3200
5)	Existing Licence ID NO. NOT APP	• Holder: NOT APPLICABLE LICABLE	6)	Existing Licence Holder Address: NOT APPLICABLE
7)	Type of applicat	ion: NEW OPERATING LICENCE	8)	Operating Licence Number: NOTAVAILABLE
9)	Vehicle Type: M	ETERED TAXI	10)	1 X 0-8 (SEATED) + 0 (STANDING)
11)	Region: UMGUN	IGUNDLOVU		
12.1	KZPRERC281378	88 - FROM PIETERMARITZ STREET ADJACENT RH	INO SUPERMARKE	T TO 50 (FIFTY) KILOMETRES RADIUS AND RETURN.

		<b>transport</b> Department: Transport		GAZETTE LGKZNG39-2020-JAN		
	MANSORANCE SALE	Province of KwaZulu-Natal		REGION: ALL		
1)		nber: APP0120719	2)	Gazette Number: LGKZNG39-2020-JAN		
3)	Applicant: BT S ID NO. 78120154 Association: BL		4)	Applicant Address: MNQUNDEKWENI LOCATION BULWER 3244		
5)	Existing Licenc ID NO. NOT APP	e Holder: NOT APPLICABLE PLICABLE	6)	Existing Licence Holder Address: NOT APPLICABLE		
7)	Type of applica	tion: NEW OPERATING LICENCE	8)	Operating Licence Number: NOTAVAILABLE		
9)	Vehicle Type: N		10)	1 X 15 (SEATED) + 0 (STANDING)		
11)	Region: SISON					
12.1	22068T22068T00	0051145 - DONNYBROOK TO PIETERMARITZBURG				
	INBOUND					
	FROM: DONNYE STREET, PITER	BROOK, ROUTE - PASSING: (MR23), MR7, MOSES MABHII MARITZ STREET, HAVELOCK STREET TO BAVERSTOCK	DA (EDENDA TAXI TERMII	LE) ROAD, LANGALIBALELE (LONGMARKET) STREET,RETIEF NAL-OFF PINE/HAVELOCK (KPC0037).		
			ROUTE - PA	SSING:HAVELOCK STREET, PINE STREET, MOSES MABHIDA		
12.2	, ,	DAD, MR7, (MR23) TO DONNYBROOK. 2051151 - DONNYBROOK TO CREIGHTON.				
		M DONNYBROOK NG: MR23,MR8,P246 TO CREIGHTON.				
	OUTBOUND: FROM UNDERBERG					
12.3		NG: P246, MR8,P89,MR23 TO BULWER. 0051152 - CENTECOW MISSION TO IXOPO.				
		1: CENTECOW MISSION ROUTE - PASSING: D1349, D134	5, P427,MR8,	MR23		
	OUTBOUND: FR TO CENTOCOW	OM: IXOPO ROUTE - PASSING: MR23, MR8,P427,D1345,L MISSION.	D1349			
12.4	2206L021004R00	0051147 - BULWER TO DURBAN				
	MANZI (MURRA)	1: BULWER, ROUTE - PASSING: D782,MR23, MR7, MOSE3 Y) ROAD, CB DOWNES, MARKET, N3, M13, OLD MAIN RO		EDENDALE) ROAD, ARCHIE GUMEDE (NEWPORT) ROAD, GLADYS FON ROAD, M13, N3 TO DURBAN.		
	OUTBOUND:					
		I ROUTE - PASSING: N3, MARKET ROAD, CB DOWNES, ( )AD, MR7, MR23,D782 TO BULWER.	GLADYS MAN	IZI (MURRAY)ROAD, ARCHIE GUMEDE (NEWPRT), MOSES MABHIDA		
	RESTRICTIONS					
12.5	_	DNLY OFF-LOADING OF PASSENGERS IS PERMITTED. T 0051150 - BULWER TO UNDERBERG	HE LOADING	OF PASSENGERS IN PINETOWN IS NOT PERMITTED.		
12.3		1: BULWER ROUTE - PASSING: MR7.P126 TO UNDERBER	PG			
		DM: UNDERBERG ROUTE - PASSING: MICH. P120 TO UNDERBER				
12.6		0051148 - BULWER TO HLANGANANI.	WER.			
	INBOUND: FROM BULWER ROUTE: MR23, MR7, D1220, MR7, P419,D1208, RETURN P419, D1208,TO HLANGANANI.					
		OM HLANGANANI NG: P419, MR7 D1220,RETURN D1220, MR7,MR23 TO BUI	LWER.			
12.7	2206L022069U10	0051149 - BULWER TO IXOPO.				
	INBOUND FROM: BULWER ROUTE - PASSING: MR7, MR23 TO IXOPO.					
		OM: IXOPO ROUTE - PASSING: MR23,MR7 TO BULWER.				
12.8	2206SC2100H31	0051146 - CENTECOW TO PIETEMARITZBURG.				
	ROUTE - PASSI	M CENTECOW MISSION. NG: (D1349, D1345, P427, P422), MR7 MOSES MABHIDA (I RMARITZ STREET,HAVELOCK STREET TO (DESTINATION		ROAD,LANGALIBALELE (LONGMARKET) STREET, RETIEF OCK TAXI TERMINAL- OFF PINE/HAVELOCK (KPC0037).		
	OUTBOUND: FR ROUTE - PASSII	OUTBOUND: FROM BAVERSTOCK TAXI TERMINAL-OFF PINE/HAVELOCK (KPC0037). ROUTE - PASSING: HAVELOCK STREET, PINE STREET, MOSES MABHIDA (EDENDALE) ROAD, MR7, (P422, P427, D1345, D1349) TO CENTECOW MISSION.				

		<b>transport</b> Department: Transport Province of KwaZulu-Natal		GAZETTE LGKZNG39-2020-JAN REGION: ALL
1)	Application Num	nber: APP0120720	2)	Gazette Number: LGKZNG39-2020-JAN
3)	Applicant: MA S ID NO. 68051954 Association: NO	26081	4)	Applicant Address: P.O. BOX 2336 PIETERMARITZBURG 3200
5)	Existing Licence ID NO. NOT APP	Holder: NOT APPLICABLE LICABLE	6)	Existing Licence Holder Address: NOT APPLICABLE
7)	Type of applicat	ion: NEW OPERATING LICENCE	8)	Operating Licence Number: NOTAVAILABLE
9)	Vehicle Type: M	ETERED TAXI	10)	1 X 0-8 (SEATED) + 0 (STANDING)
11)	Region: UMGUN	GUNDLOVU		
12.1	KZPRERC281378	8 - FROM PIETERMARITZ STREET ADJACENT RH	INO SUPERMARKE	T TO 50 (FIFTY) KILOMETRES RADIUS AND RETURN.

	<b>transport</b> Department:         Transport         Province of KwaZulu-Natal		GAZETTE LGKZNG39-2020-JAN REGION: ALL
1)	Application Number: APP0120721	2)	Gazette Number: LGKZNG39-2020-JAN
3)	Applicant: DV MVELASE ID NO. 7104175328080 Association: NOT AVAILABLE	4)	Applicant Address: 4444 ENOCH SONTONGA AVENUE WOODLANDS EXTENTION PIETERMARITZBURG 3201
5)	Existing Licence Holder: NOT APPLICABLE ID NO. NOT APPLICABLE	6)	Existing Licence Holder Address: NOT APPLICABLE
7)	Type of application: NEW OPERATING LICENCE	8)	Operating Licence Number: NOTAVAILABLE
9)	Vehicle Type: METERED TAXI	10)	1 X 0-8 (SEATED) + 0 (STANDING)
11)	Region: UMGUNGUNDLOVU		
12.1	KZPRERC2810358 - FROM RETIEF STREET ADJACENT SUPERS/	AVE TO THE POINTS	WITHIN THE RADIUS OF 50KM AND RETURN.

		<b>transport</b> Department: Transport Province of KwaZulu-Natal		GAZETTE LGKZNG39-2020-JAN REGION: ALL
1)	Application Nur	nber: APP0120723	2)	Gazette Number: LGKZNG39-2020-JAN
3)	Applicant: D V N ID NO. 71041753 Association: NC	328080	4)	Applicant Address: 4444 ENOCH SONTONGA AVENUE WOODLANDS EXT PIETERMARITZBURG 3201
5)	Existing Licence ID NO. NOT APF	e Holder: NOT APPLICABLE PLICABLE	6)	Existing Licence Holder Address: NOT APPLICABLE
7)	Type of applicat	tion: NEW OPERATING LICENCE	8)	Operating Licence Number: NOTAVAILABLE
9)	Vehicle Type: M	ETERED TAXI	10)	1 X 0-8 (SEATED) + 0 (STANDING)
11)	Region: UMGUN	IGUNDLOVU		
12.1	KZPRERC28103	58 - FROM RETIEF STREET ADJACENT SUPERSAV	E TO THE POINTS	WITHIN THE RADIUS OF 50KM AND RETURN.

	<b>transport</b> Department:         Transport         Province of KwaZulu-Natal		GAZETTE LGKZNG39-2020-JAN REGION: ALL
1)	Application Number: APP0120724	2)	Gazette Number: LGKZNG39-2020-JAN
3)	Applicant: D V MVELASE ID NO. 7104175328080 Association: NOT AVAILABLE	4)	Applicant Address: 4444 ENOCH SONTONGA AVENUE WOODLANDS EXT PIETERMARITZBURG 3201
5)	Existing Licence Holder: NOT APPLICABLE ID NO. NOT APPLICABLE	6)	Existing Licence Holder Address: NOT APPLICABLE
7)	Type of application: NEW OPERATING LICENCE	8)	Operating Licence Number: NOTAVAILABLE
9)	Vehicle Type: METERED TAXI	10)	1 X 0-8 (SEATED) + 0 (STANDING)
11)	Region: UMGUNGUNDLOVU		
12.1	KZPRERC2810358 - FROM RETIEF STREET ADJACENT SUPERS	AVE TO THE POINTS	WITHIN THE RADIUS OF 50KM AND RETURN.

		<b>transport</b> Department: Transport Province of KwaZulu-Natal		GAZETTE LGKZNG39-2020-JAN REGION: ALL
1)	Application Num	ber: APP0120725	2)	Gazette Number: LGKZNG39-2020-JAN
3)	Applicant: SW N ID NO. 80031253 Association: NC	37085	4)	Applicant Address: 16 LANGFORD ROAD WESTGATE
				3201
5)	Existing Licence ID NO. NOT APP	▶ Holder: NOT APPLICABLE LICABLE	6)	Existing Licence Holder Address: NOT APPLICABLE
7)	Type of applicat	ion: NEW OPERATING LICENCE	8)	Operating Licence Number: NOTAVAILABLE
9)	Vehicle Type: M	ETERED TAXI	10)	1 X 0-8 (SEATED) + 0 (STANDING)
11)	Region: UMGUN	GUNDLOVU		
12.1	KZPRERC281030	9 - FROM CHURCH STREET ADJACENT FREEDOM	M SQUARE PARK TO	D POINTS WITHIN THE RADIUS OF 50KM AND RETURN.

	<b>transport</b> Department:         Transport         Province of KwaZulu-Natal		GAZETTE LGKZNG39-2020-JAN REGION: ALL
1)	Application Number: APP0120727	2)	Gazette Number: LGKZNG39-2020-JAN
3)	Applicant: TB MTHALANE ID NO. 7412095459087 Association: NOT AVAILABLE	4)	Applicant Address: 427 UNIT 4 AZALEA LOCATION PIETERMARITZBURG 3201
5)	Existing Licence Holder: NOT APPLICABLE ID NO. NOT APPLICABLE	6)	Existing Licence Holder Address: NOT APPLICABLE
7)	Type of application: NEW OPERATING LICENCE	8)	Operating Licence Number: NOTAVAILABLE
9)	Vehicle Type: METERED TAXI	10)	1 X 0-8 (SEATED) + 0 (STANDING)
11)	Region: UMGUNGUNDLOVU		
12.1	KZPRERC2810309 - FROM CHURCH STREET ADJACENT FREED	OM SQUARE PARK T	O POINTS WITHIN THE RADIUS OF 50KM AND RETURN.

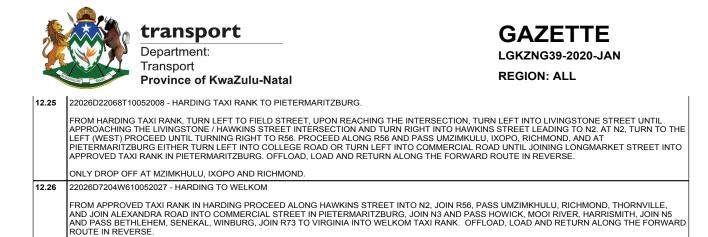
		<b>transport</b> Department: Transport Province of KwaZulu-Natal		GAZETTE LGKZNG39-2020-JAN REGION: ALL
1)	Application Nun	nber: APP0120730	2)	Gazette Number: LGKZNG39-2020-JAN
3)	Applicant: BE M ID NO. 80081260 Association: NC	007082	4)	Applicant Address: M5 MABUZA ROAD ASHDOWN PIETERMARITZBURG 3201
5)	Existing Licence ID NO. NOT APP	e Holder: NOT APPLICABLE PLICABLE	6)	Existing Licence Holder Address: NOT APPLICABLE
7)	Type of applicat	ion: NEW OPERATING LICENCE	8)	Operating Licence Number: NOTAVAILABLE
9)	Vehicle Type: M	ETERED TAXI	10)	1 X 0-8 (SEATED) + 0 (STANDING)
11)	Region: UMGUN	IGUNDLOVU		
12.1	KZPRERC281388	36 - FROM BURGER STREET ADJACENT MCDONA	LS CENTRE TO 50	KILOMETERS RADIUS.

		transport		GAZETTE
4		Department:	LGKZNG39-2020-JAN	
5		Transport Province of KwaZulu-Natal		REGION: ALL
1)	Application Nun	nber: APP0120735	2)	Gazette Number: LGKZNG39-2020-JAN
3)	Applicant: SH N ID NO. 77041658 Association: NC	301085	4)	Applicant Address: 21 WASHINGTON ROAD SCOTTSVILLE PIETERMARITZBURG 3201
5)	Existing Licence ID NO. NOT APF	Beneficial Holder: NOT APPLICABLE	6)	Existing Licence Holder Address: NOT APPLICABLE
7)	Type of applicat	ion: NEW OPERATING LICENCE	8)	Operating Licence Number: NOTAVAILABLE
9)	Vehicle Type: O	THER	10)	1 X 0 (SEATED)
11)	Region: UMGUN	IGUNDLOVU		

No. 2163 209

	i Maxwall	transport		GAZETTE LGKZNG39-2020-JAN
4		Fransport Province of KwaZulu-Natal		REGION: ALL
1)	Application Numb	er: APP0120738	2)	Gazette Number: LGKZNG39-2020-JAN
3)	Applicant: MO HL ID NO. 650513556 Association: THU		4)	<b>Applicant Address:</b> PO BOX 157 HARDING KWAZULU-NATAL
5)	Existing Licence I ID NO. NOT APPL	Holder: NOT APPLICABLE CABLE	6)	4680 Existing Licence Holder Address: NOT APPLICABLE
7)	Type of application	n: NEW OPERATING LICENCE	8)	Operating Licence Number: NOTAVAILABLE
9)	Vehicle Type: MIN		10)	1 X 14 (SEATED) + 0 (STANDING)
11)	Region: UGU-OG			
12.1	FROM AN APPROV LIVINGSTONE STE AT N2 TURN TO LE	EET UNTIL YOU APPROACH LIVINGSTONE HAWKINS	STREET INTE	ET, UPON REACHING THE INTERSECTION TURN LEFT INTO ERSECTION, TURN RIGHT INTO HAWKINS STREET LEADING TO N2, FF – LOAD ) PROCEED UNTIL YOU REACH MATATIELE TAXI RANK
12.2		50056 - HARDING TO CARLETONVILLE (NW)		
	LIVINGSTONE STF AT N2 JOIN R56, P	EET UNTIL YOU APPROACH LIVINGSTONE /HAWKINS	STREET INT WARDEN VIL	UPON REACHING THE INTERSECTION TURN LEFT INTO ERSECTION, TURN RIGHT INTO HAWKINS STREET LEADING TO N2 LERS, VEREENINING (DROP & PASS), JOIN M2 TO CARTONVILLE E THE SAME ROUTE.
12.3	2100HE6100G7101	50059 - HARDING TO ORKNEY		
	LIVINGSTONE STF N2, AT N2 JOIN R5	EET UNTIL YOU APPROACH LIVINGSTONE / HAWKINS 6 PASS UMZIMKULU, IXOPO, RICHMOND, PIETERMARI N TOWARDS BETLEHEM, PASS BETLEHEM, LANDRY&	STREET INT	UPON REACHING THE INTERSECTION TURN LEFT INTO TERSECTION, TURN RIGHT INTO HAWKINS STREET LEADING TO ROP AND PASS), JOIN THE N3 PASS HOWICK, MOOI RIVER, D AND STRAIGHT TO THE TAXI RANK IN ORKNEY AND USE THE
12.4	2100HE6100IN101	50055 - HARDING TO RUSTENBURG		
	LIVINGSTONE STF N2 JOIN R56, PAS N1 NORTH GOING	EET UNTIL YOU APPROACH LIVINGSTONE / HAWKINS S UMZIMKULU, IXOPO, RICHMOND, PIETERMARITZBUR	STREET INT RG (DROP AN	UPON REACHING THE INTERSECTION TURN LEFT INTO TERSECTION, TURN RIGHT INTO HAWKINS STREET LEADING N2 AT ID PASS), JOIN N3 TO JOHANNESBURG PROCEED UNTIL YOU JOIN EED UNTIL JOINING R511 PROCEED TO N4 TO RUSTENBURG TAXI
12.5	22026D11008Z100	2026 - HARDING TO JOHANNESBURG		
	AND JOIN ALEXAN VILLIERS, HEIDEL	DRA ROAD INTO COMMERCIAL STREET IN PIETERMAI BERG, BOKSBURG, SPRUIT, ALBERTON AND JOINING I	RITZBURG, J M2 TO RISSI	O N2, JOIN R56, PASS UMZIMKHULU, RICHMOND, THORNVILLE, IOIN N3 AND PASS HOWICK, MOOI RIVER, HARRISMITH, WARDEN, K STREET AND TURN RIGHT INTO DE VILLIERS IN JOHANNESBURG IRG. OFFLOAD, LOAD AND RETURN ALONG THE FORWARD ROUTE
12.6	22026D21004R100	52004 - HARDING TAXI RANK TO DURBAN.		
	UNTIL APPROACH AND TURN TO THI ROAD, TURN RIGH (OFFLOAD & LOAD	ING LIVINGSTONE / HAWKINS STREET INTERSECTION E RIGHT (EAST) PROCEED AND TURN LEFT INTO JOYN IT TO OLD MAIN ROAD (TE HUIS), TURN RIGHT TO MOI )), (SWINTON ROAD), PROCEED TO N2 UNTIL YOU JOI STREET, WARWICK AVENUE, OLD DUTCH ROAD, CENT	I, TURN RIGH IER ROAD, T BENI ROAD J N SMITH STI	G THE INTERSECTION, TURN LEFT INTO LIVINGSTONE STREET IT INTO HAWKINS STREET LEADING TO N2. PROCEED ALONG N2 URN LEFT INTO PROSPECTON ROAD, TURN RIGHT TO WILCOX IOIN HIMALAYAS ROAD (PENDLEBURY ROAD), TO RANK 59A REET, WARWICK AVENUE, OLD DUTCH ROAD, CENTENARY UNTIL IL YOU REACH RANK B. OFFLOAD, LOAD AND RETURN ALONG THE
12.7	22026D22024E100	52009 - HARDING TAXI RANK TO KOKSTAD.		
	STREET UNTIL YC PROCEED ALONG	U APPROACH THE LIVINGSTONE / HAWKINS STREET I	INTERSECTI	EACHING THE INTERSECTION, TURN LEFT INTO LIVINGSTONE ON TURN RIGHT INTO HAWKINS STREET LEADING TO N2. IVED TAXI RANK IN KOKSTAD TAXI RANK OFFLOAD, LOAD AND
12.8	22026D22026D000	52007 - HARDING TAXI RANK TO IZINGOLWENI.		
	STREET UNTIL YC PROCEED ALONG	U APPROACH THE LIVINGSTONE / HAWKINS STREET I	INTERSECTI YOU TURN 1	EACHING THE INTERSECTION YOU TURN LEFT INTO LIVINGSTONE ON; TURN RIGHT INTO HAWKINS STREET LEADING TO N2. TO THE RIGHT INTO APPROVED TAXI RANK IN IZINGOLWENI.
12.9	22026D22026D000	52010 - HARDING TAXI RANK TO EGUGWINI.		
	STREET UNTIL AP PROCEED ALONG	PROACHING THE LIVINGSTONE / HAWKINS STREET IN	ITERSECTIO	CHING THE INTERSECTION, TURN LEFT INTO LIVINGSTONE N; TURN RIGHT INTO HAWKINS STREET LEADING TO N2. E LEFT TO UMZIMKULU ROAD AND PROCEED INTO APPROVED TE IN REVERSE.
12.10	22026D22026D000	52011 - HARDING TO KWA-JALI		
	STREET UNTIL AP PROCEED ALONG	PROACHING THE LIVINGSTONE / HAWKINS STREET IN	ITERSECTIO	CHING THE INTERSECTION, TURN LEFT INTO LIVINGSTONE N; AND TURN RIGHT INTO HAWKINS STREET LEADING TO N2. EFT (WEZA ROAD), PROCEED AGAIN INTO APPROVED TAXI RANK N REVERSE.

		transport		CAZETTE
235		transport		GAZETTE
1 A		Department: Transport		LGKZNG39-2020-JAN
	SIGNALINE SALVE	Province of KwaZulu-Nata	al	REGION: ALL
12.11	FROM APPROVE STREET UNTIL A ALONG N2 AND FORWARD ROU	APPROACHING THE LIVINGSTONE / H TURN LEFT (WEST) PROCEEDS INTO TE IN REVERSE.	AWKINS STREET INTERSECTION; TURN RIGHT ) APPROVED TAXI RANK IN IKHWEZI (WEZA RO/	ERSECTION, YOU TURN LEFT INTO LIVINGSTONE INTO HAWKINS STREET LEADING TO N2. PROCEED AD). OFFLOAD, LOAD AND RETURN ALONG THE
12.12	22026D22026D00	0052013 - HARDING TAXI RANK TO WI	EZA SAWMILL.	
	STREET UNTIL Y	YOU APPROACH THE LIVINGSTONE / NG N2 AND TURN LEFT (WEZA ROAD)	T TO FIELD STREET UPON REACHING THE INTE HAWKINS STREET INTERSECTION; TURN RIGHT INTO APPROVED TAXI RANK IN SAWMILL. OFFL	ERSECTION, TURN LEFT INTO LIVINGSTONE T INTO HAWKINS STREET LEADING TO N2. .OAD, LOAD AND RETURN ALONG THE FORWARD
12.13	22026D22026D00	0052014 - HARDING TAXI RANK TO KV	VA MBOTHO.	
	STREET UNTIL A	APPROACHING THE LIVINGSTONE / H TURN RIGHT (EAST), PROCEED INTO		ERSECTION TURN LEFT INTO LIVINGSTONE INTO HAWKINS STREET LEADING TO N2. PROCEED OAD, LOAD AND RETURN ALONG THE FORWARD
12.14	22026D22026D00	0052015 - HARDING TO SANTOMBE		
	STREET UNTIL A ALONG N2 AND ROUTE IN REVE	APPROACHING LIVINGSTONE / HAWK TURN RIGHT (EAST), PROCEED INTO RSE.	T TO FIELD STREET UPON REACHING THE INTE INS STREET INTERSECTION, TURN RIGHT INTO APPROVED TAXI RANK IN SANTOMBE. OFFLOA	HAWKINS STREET LEADING TO N2. PROCEED
12.15	22026D22026D00	0052016 - HARDING TAXI RANK TO NY	/USWA.	
	STREET UNTIL Y	YOU APPROACH THE LIVINGSTONE / NG N2 AND TURN RIGHT (EAST), PRO	T TO FIELD STREET UPON REACHING THE INTE HAWKINS STREET INTERSECTION; TURN RIGHT CEED INTO APPROVED TAXI RANK IN NYUSWA.	
12.16	22026D22026D00	0052017 - HARDING TO RIETVLEI		
12.17	STREET UNTIL A ALONG N2 AND RIETVLEI. OFFLO	APPROACHING THE LIVINGSTONE/HA	YOU JOIN R56 (MANUBER) AND TURN RIGHT AN	NTO HAWKINS STREET LEADING TO N2. PROCEED
12.17	FROM APPROVE STREET UNTIL Y PROCEED ALON	ED TAXI RANK IN HARDING TURN LEF YOU APPROACH THE LIVINGSTONE / IG N2 AND TURN LEFT AND PROCEEI	HAWKINS STREET INTERSECTION; TURN RIGHT	ERSECTION, YOU TURN LEFT INTO LIVINGSTONE T INTO HAWKINS STREET LEADING TO N2. OAD AND PROCEED INTO APPROVED TAXI RANK
12.18	22026D22026D00	0052019 - HARDING TO KWA-GQIGQA		
	UNTIL APPROAD	CHING THE LIVINGSTONE / HAWKINS LEFT AND PROCEED ALONG BIZANA	T TO FIELD STREET UPON REACHING THE INTE STREET INTERSECTION, TURN RIGHT INTO HA ROAD UNTIL YOU TURN TO THE LEFT TO KWA- RN ALONG THE FORWARD ROUTE IN REVERSE.	WKINS STREET LEADING TO N2. AT HAWKINS GQIGQA ROAD P327 AND PROCEED INTO
12.19	22026D22026D00	0052020 - HARDING TO KWAMACHI		
	LEFT INTO LIVIN ROAD UNTIL YO	IGSTONE STREET UNTIL YOU APPRO	ACH THE LIVINGSTONE / HAWKINS STREET YO	ONE / FIELD STREET INTERSECTION, YOU TURN U TURN TO THE LEFT AND PROCEED WITH BIZANA XI RANK. OFFLOAD, LOAD AND RETURN ALONG
12.20	22026D22026D00	0052021 - HARDING TO UMZIMKHULU		
		ED TAXI RANK IN HARDING PROCEED AND RETURN ALONG THE FORWAR	) ALONG HAWKINS STREET INTO N2, JOIN R56 T D ROUTE IN REVERSE.	TO APPROVED TAXI RANK UMZIMKHULU.
12.21		0052022 - HARDING TO BIZANA.		
	INTO R56 TO AP ROUTE IN REVE	PROVED TAXI RANK IN BIZANA IN TH RSE.	E EASTERN CAPE. OFFLOAD, LOAD AND RETUR	
12.22	THEN TURN LEF OFFLOAD, LOAD	T INTO N2 TOWARDS UMTATA, TURN O AND RETURN ALONG THE FORWAR		PROVED TAXI RANK IN FLAGSTAFF.
	ALTERNATIVELY HARDING.	Y: TURN AT MAGUSHENI (R61) TOWA	RDS BIZANA, TURN LEFT AND JOIN HARDING RO	DAD AT THE NOMLACU TURN OFF PROCEED TO
12.23	AND TURN LEFT FLAGSTAFF (DR	TOWARDS UMTATA AND TURN LEFT ROP OFF), PROCEED ALONG R61 TO L		
12.24	22026D22067A10	0052006 - HARDING TO PORT SHEPS	TONE	
	UNTIL APPROAC ALONG N2, TUR	CHING THE LIVINGSTONE / HAWKINS	STREET INTERSECTION, AND TURN RIGHT INTO	CTION, TURN LEFT INTO LIVINGSTONE STREET O HAWKINS STREET LEADING TO N2. PROCEED ONE. OFFLOAD, LOAD AND RETURN ALONG THE



×.		transport			
25		transport Department:		GAZETTE	
2		Transport		LGKZNG39-2020-JAN	
	AND STRUCTURE SALM	Province of KwaZulu-Natal		REGION: ALL	
1)	Application Nu	nber: APP0120741	2)	Gazette Number: LGKZNG39-2020-JAN	
3)	Applicant: S SHID NO. 4910090		4)	Applicant Address: P O BOX 171	
		ANGWE-BHEKUZULU TAXI ASSOCIATION		LOSKOP	
				KWAZULU-NATAL 3330	
5)	Existing Licence ID NO. NOT APP	e Holder: NOT APPLICABLE PLICABLE	6)	Existing Licence Holder Address: NOT APPLICABLE	
7)	Type of applica	tion: NEW OPERATING LICENCE	8)	Operating Licence Number: LGKZN0303000251	
9)	Vehicle Type: N		10)	1 X 15 (SEATED) + 0 (STANDING)	
11)	Region: UTHUK				
12.1	FROM AMANGW MOTEL A1310 N BONKUHLE HIG TOBROOMCLIFI MAYISEIA BOTT	KOMAKAZINI VIA BLOSE D1252, MJWAELI & MOYENI D H SCHOOL, BATA CO GO TO KWAMDAKANE, LINDOKU FE TO ALEXANDR STREET INTO TAXI RANK. FROM ES	214, DLANGAL HLE STORE, JA TCOURT TOW STORE, LINDOR	ROADA1307, EMANGWENI ROAD L468, NKOMOKAZINI ROAD D1252. AIA STORE, CHOTHWANE PRIMARY SCHOOL, MDUNTSHINI, AFTA STORE, MAYISELA BOTTLE STORE GO TO P10 N PICK UP AT TAXI RANK, ALEXANDRA STREET, JOIN P10 TO KUHLE, BATA CO, JOINP214 MOYENI, BONOKUHLE, MJWAYELI,	
12.2	2202EN2202EN	00053909 - LOSKOP TO EMMAUS			
	TO EMMAUS HO		S TAXI RANK, O	FLOADING PASSENGERS, PROCEED STRAIGHT UNTIL TAKE LEFT DFFLOADING, LOADING PASSENGERS AND RETURN, FROM T TAXI RANK.	
12.3	2202EN2202EN0	00053916 - MNGONYANE TO ESTCOURT			
	FROM MNGONYAMENI PASS KWAMAQWE TURN RIGHT TO JOIN D1282, PICK UP AT MADIPHIRI, BUTHELEZI GARAGE, MGANGENI AND OFF LOAD AT BATA SHOE COMPANY, LINDOHUHLE STORE, JAFTER STORE, ROSEDALE DRYCOAT , TESION, MERLY JOIN BROOMDIFF ROAD TO ALEXANDRA STREET AND ENTER ESTCOURT TAXI RANK AND RETURN ALONG THE SAME ROUTE.				
12.4	2001A12202EN10053928 - LOSKOP TO DRAKENSBURG SUN				
	FROM APPROVED TAXI RANK IN TRIBAL COURT TURN LEFT TO JOIN D128, TURN RIGHT TO CHURIC, SAVEMORE, BONKHULE HIGH SCHOOL, MJUREYELI PRIMARY SCHOOL, BHENGU STORE AND TURN LEFT TO JOIN R600, LOADING AND OFF LOADING AT NESS HOTEL, CHAMPAGNE SPORT, TURN RIGHT TO JOIN SOUTHERN SUN ROAD.				
12.5	2202EN2202EN0	00053917 - NGONYAMENI TO ESTCOURT			
	FROM NGONYAMENI TAKE D1252, TURN LEFT TO VOVAYI ROAD, LOADING PASSENGERS AT KWAMTHEMBU STORE, MNGUNI STORE, PASS MAYISELA BOTTLE STORE, TURN RIGHT TO P10, OFFLOADING PASSENGERS, PASS BATA SHOE COMPANY, LINDOKUHLE STORE, JAFTER STORE, ROSEDALE, DRYCOTT, TENSION, MORLEGH, JOIN BROOMCLIFF ROAD TO ALEXANDRA STREET TOWARDS TAXI RANK, OFFLOADING, LOADING PASSENGERS AND RETURN ALONG THE SAME ROUTE.				
12.6	2001A12202EN1	0053912 - DRYCOTT TO ESTCOURT			
	FROM DRYCOTT TAKE P28, KWA NATHAM, TURN RIGHT D75 COTINA, PICK UP PASSENGERS AND OFF LOADING PASSENGERS AT TATAZELA HIGH SCHOOL, CLINIC, TURN RIGHT JOIN P28, SKHAKHANE STORE, BHEKUZULU PRIMARY SCHOOL, JOIN LOMODE ROAD 1384/5, PICK UP PASSENGERS AT KWAMKHWANAZI STORE, NEW CANAAN SCHOOL, PASS ROSEDALE, TURN LEFT JOIN P10, PICK UP AT DRYCOTT STORE, EMKHUNJINI AND TENSION, TURN RIGHT TO MAHLUBI HIGH SCHOOL, LOADING AND OFF-LOADING PASSENGERS, TURN BACK TO P10, TURN RIGHT TO JOIN BHONDWE EPHANGWENI AND BACK JOIN P10, AGAIN LOADING AT ENNERSDALE, TURN RIGHT TO SATABANE STORE, LOADING AND OFF-LOADING PASSENGERS, TURN TO P10, MOORLEIGH, JOIN BROOMCLIFF ROAD, TONGAAT MASONITE, TURN RIGHT , JOIN ALEXANDRA STREET, TURN RIGHT TO HARDING STREET TO ESTCOURT HOSPITAL, TURN TO ESTCOURT TAXI RANK, PICK UP PASSENGERS AND LOADING PASSENGERS.				
		RT TAXI RANK TURN LEFT TO ALEXANDRA STREET, J( AT MOERIGH, TENSION, DRYCOTT (CONDITION 3 TO A		FFE ROAD, TURN RIGHT TO JOIN P10, NO PICKING UP	
12.7	2001A12202DH1	0053910 - LOSKOP TO LADYSMITH			
	FROM AMANGWE TRIBAL COURT (TAXI RANK), TAKE LEFT JOIN P10, PROCEED STRAIGHT, TAKE RIGHT JOIN R600, STRAIGHT TO SPRINGFIELD (WINTERTON), TURN RIGHT STRAIGHT TO LADYSMITH, OFFLOADING PASSENGERS, LOADING AND RETURN, STRAIGHT TO WINTERTON, TAKE SPRINGFIELD, JOIN R600, PROCEED TO P10, TURN RIGHT TO AMANGWE TRIBAL COURT TAXI RANK, PICK UP PASSENGERS AND OFFLOADING PASSENGERS.				
12.8	2001A12202ER1	0053911 - LOSKOP TO BERGVILLE			
		/E TRIBAL COURT (TAXI RANK), TAKE LEFT JOIN P10, I STRAIGHT TO BERGVILLE TAXI RANK, OFFLOADING P		TURN RIGHT TO R600, STRAIGHT PASS WINTERTON, NO LOADING	
	RESTRICTION.				
	FROM BERGVIL TRIBAL COURT			ERTON, BACK TO R600, TURN LEFT TO P10 BACK TO AMANGWE	
12.9	2202EN2202EN	00053913 - WHITE MOUNTAIN POLICE STATION TO ESC	COURT		
		RIGHT TO P10 TENSION, MORLEGH, JOIN BROOM CL		RE, DRIVE THROUGH BHEKUZULU AREA, PASS TATAZELA HIGH LEXANDRA STREET, TOWARDS TAXI RANK, LOADING	
12.10	2001A12202EF0	0053914 - LOSKOP TO WINTERTON			
	FROM AMANGWE TRIBAL COURT (TAXI RANK), TAKE LEFT JOIN P10, LOADING AND OFF LOADING, TURN RIGHT TO R600, STRAIGHT TO WINTERTON, LOADING AND OFFLOADING, LOADING AT WINTERTON AND RETURN ALONG THE SAME ROUTE.				

	2%	4	~
M		transport	GAZETTE
Sh		Department: Transport	LGKZNG39-2020-JAN
	ANSWERINE SALVE	Province of KwaZulu-Natal	REGION: ALL
12.11	2202EN2202EN0	00053915 - NKOMOKAZINI TO ESCOURT	
	STORE, ROSED		TO P10, OFFLOADING PASSENGERS, BATA SHOE COMPANY, LINDOKUHLE STORE, JAFTER OIN BROOMCLIFF ROAD TO ALEXANDRA STREET TOWARDS TAXI RANK, OFFLOADING, //E ROUTE.
12.12	2001A12202EN1	0053918 - ROSEDALE TO ESTCOURT	
			IT TO P10, PASS DRYCOTT, TENSION, MORLEGH, JOIN BROOMCLIFF ROAD TO ALEXANDRA 3 PASSENGERS AND RETURN ALONG THE SAME ROUTE.
12.13		00053919 - KWAVALA TO ESTCOURT	
	P10, OFFLOADI	NG PASSENGERS, NO LOADING PASSE LEGH, JOIN BROOMCLIFF ROAD TO ALE	T TO JOIN D1252, BUTHELEZI GARAGE, PICK UP PASSENGERS AND LOADING TURN RIGHT JOIN NGERS AT BATA SHOE COMPANY, LINDOKUHLE STORE, JAFTER STORE, ROSEDALE, DRYCOTT, XANDRA STREET TOWARDS TAXI RANK, OFFLOADING, LOADING PASSENGERS AND RETURN
12.14	2202EN2202EN0	00053920 - MADOLOBHENI TO ESTCOUF	रा
	MYANGWENI, E LOADING TURN STORE, ROSED	MADOLOBHENI, KWAVAL, MANDABENI, RIGHT JOIN P10, OFFLOADING PASSEN	ZWQANE, SIMANGAMEHLO, LOADING PASSENGERS THERE, PASS HADEBE STORE, MAGQAWE, MADIPHINI, TURN RIGHT TO JOIN D1252, BUTHELEZI GARAGE, PICK UP PASSENGERS AND VGERS, NO LOADING P[ASSENGERS AT BATA SHOE COMPANY, LINDOKUHLE STORE, JAFTEER OIN BROOMCLIFF ROAD TO ALEXANDRA STREET TOWARDS TAXI RANK, OFFLOADING, ME ROUTE.
12.15	2202EN2202EN0	00053921 - MANDEBENI TO ESTCOURT	
	OFFLOADING PA	ASSENGERS, NO LOADING PASSENGER	11252, BUTHELEZI GARAGE, PICK UP AND LOADING PASSENGERS, TURN RIGHT JOIN P10, RS AT BATA SHOE COMPANY, LINDOKUHLE STORE, JAFTER STORE, ROSEDALE, DRYCOTT, XANDRA STREET TOWARDS TAXI RANK OFFLOADING, LOADING PASSENGERS AND RETURN
12.16	2202EN2202EN0	00053922 - MAKEKENI TO ESTCOURT	
	JOIN P10, OFFL DRYCOTT, TEN	OADING PASSENGERS, NO LOADING PA	D1252, BUTHELEZI GARAGE, PICK UP PASSENGERS AND LOADING PASSENGERS, TURN RIGHT ASSENGERS AT BATA SHOE COMPANY, LINDOKUHLE STORE, JAFTER STORE, ROSEDALE, DAD TO ALEXANDRA STREET TOWARDS TAXI RANK, OFFLOADING, LOADING PASSENGERS AND
12.17	2202EN2202EN0	00053923 - NGODINI TO ESTCOURT	
	TURN RIGHT JO	NN P10, OFFLOADING PASSENGERS, NO YCOTT, TENSION, MORLEGH, JOIN BRC	GHT TO JOIN D1252, BUTHELEZI GARAGE, PICK UP PASSENGERS AND LOADING PASSENGERS, D LOADING PASSENGERS AT BATA SHOE COMPANY, LINDOKUHLE STORE, JAFTER STORE, DOMCLIFF ROAD TO ALEXANDRA STREET TOWARDS TAXI RANK, OFFLOADING, LOADING
	MOERIGH, TENS	SION, DRYCOTT, ROSEDALE, JAPHTAR	DRA STREET, JOIN BROOMCLIFF ROAD, TURN RIGHT JOIN P10, NO PICKING PASSENGERS AT STORE, BATA SHOE COMPANY, TURN LEFT JOIN D1252, PICK UP PASSENGERS AND E, MADIPHINI TO NGODINI. (TO PROVIDE A RANK PERMIT)
12.18	2202EN2202EN0	00053924 - NYEZANE TO ESTCOURT	
	OFFLOADING PA	ASSENGERS, NO LOADING PASSENGE	HT TO JOIN D1252, BUTHELEZI GARAGE, LOADING PASSENGERS, TURN RIGHT JOIN P10, RS AT BATA SHOE COMPANY, LINDOKUHLE STORE, JAFTER, STORE, ROSEDALE, DRYCOTT, XANDRA STREET TOWARDS TAXI RANK OFFLOADING, LOADING PASSENGERS AND RETURN
12.19	2202EN2202EN0	00053925 - MQEDANDABA TO ESTCOUR	Т
	STORE, SAVEM	ORE, CLINIC, BATA SHOE COMPANY, K SION, MORLEGH JOIN BROOMCLIFF RO	SSENGERS THERE, JOIN P10, PASS DLANGALALA STORE, MDUNTSHINI, MJWAYELI, BHENGU WAMDAKANE, LOSKOP POLICE STATION, LINDOKUHLE STORE, JAFTER STORE, ROSEDALE, IAD TO ALEXANDRA STREET TOWARDS TAXI RANK, OFFLOADING, LOADING AND RETURN
	RETURN.		
			DRA STREET, JOIN BROOMCLIFFE ROAD, TURN RIGHT P10, NO PICKING PASSENGERS AT S AT ROSEDALE, JAPHTAR STORE, TURN RIGHT TO MQEDANDABA.
12.20		00053926 - TATANE TO ESTCOURT	
	PASS LINDOKU		IG PASSENGERS AT AMANGWE TAXI RANK, PASS BATA SHOE COMPANY, ALONG THE WAY, E, NO LOADING PASSENGERS AT DRYCOTT, TENSION, MORLEGH, JOIN BROOMCLIFF ROAD TO ING, LOADING PASSENGERS.
	RETURN.		
		TENSION, DRYCOTT, PICK UP PASSEN	DRA STREET, JOIN BROOMCLIFFE ROAD, TURN RIGHT JOIN P10, NO PICKING UP PASSENGERS GERS AT ROSEDALE, JAPTHAR STORE, BATA SHOE COMPANY, STRAIGHT TO AMANGWE TRIBAL
12.21	2001A12202EN1	0053927 - LOSKOP TO ESTCOURT	
	LOADING, BATA	SHOE CO. KWAMDAKANE, LOSKOP PC	D214 MJWAYELI PRIMARY SCHOOL BHENGU STORE. SAVE MOR STORE, CLINIC JOIN P10 JLICE STATION, LINDOKUHLE DRYCOTT STORE OFF – LOADING TENISIN MOONILIEGH TURN TURN RIGHT JOIN ALEXANDRA STREET TURN RIGHT COME TO ESTCOURT.
			TREET AND TURN RIGHT TO LOSKOP ROAD P10 TO AMANGWE TAXI RANK AND RETURN.
12.22		00053930 - MYANGWENI TO ESTCOURT	
			SLIMANGAMEHLO, EMADOLOBHENI, MFOLOMA, NYAMAMBI, MANDABENI, NGODINI OFF ESTCOURT TAXI RANK VIA BROOMCLIFF ROAD TO ALEXANDRA STREET INTO TAXI RANK.

		transport		GAZETTE	
		Transport		LGKZNG39-2020-JAN	
	ANALISTIKATIE SALIK	Province of KwaZulu-Natal		REGION: ALL	
1)		nber: APP0120745	2)	Gazette Number: LGKZNG39-2020-JAN	
3)	Applicant: SLL ID NO. 82030309 Association: DU		4)	Applicant Address: PO BOX 1264 DUNDEE 3000	
5)	Existing Licenc ID NO. NOT APP	e Holder: NOT APPLICABLE PLICABLE	6)	Existing Licence Holder Address: NOT APPLICABLE	
7)	Type of applica	tion: NEW OPERATING LICENCE	8)	Operating Licence Number: NOTAVAILABLE	
9)	Vehicle Type: N	IINIBUS	, 10)	1 X 15 (SEATED) + 0 (STANDING)	
11)	Region: UMZIN	YATHI			
12.1	21004P21003Q1	0047348 - DUNDEE TO POMEROY (VIA HELPMEKAAR	)		
	PROCEED ALON R33 TO POMER	NG VICTORIA STREET, LEFT INTO WILSON STREET (F	R33), PROCEED	ITH STREET, TURN RIGHT INTO VICTORIA STREET (R68), ALONG WILSON STREET, FOLLOW R33 TO HELPMEKAAR, FOLLOW E STREET, TURN LEFT INTO POMEROY TAXI RANK AND RETURN	
12.2	21004P21004Q0	0047605 - DUNDEE TO JOHANNESBURG:			
	JOHANNESBUR STREET, PROCI STREET, TURN INTO WANDERE FORWARD ROU ALTERNATIVE F N3 TOWARDS JU	EED WITH END STREET OFFRAMP INTO ANDERSON. LEFT INTO COMMISSIONER STREET (R24), TURN RIG RS STREET, TURN LEFT INTO NOORD STREET (JOH. ITE IN REVERSE. ROUTE 2: FROM DUNDEE TAXI RANK PROCEED AS PE OHANNESBURG, FOLLOW N3 TO JOHANNESBURG, T	AMP INTO SIEME STREET, PROCE SHT INTO RISSIK ANNESBURG RA ER ROUTE ABO URN RIGHT INTO	RT ROAD (M31), PROCEED WITH SIÈMERT ROAD, INTO END ED WITH ANDERSON STREET, TURN RIGHT INTO NUGGET STREET (M9), TURN RIGHT INTO DE VILLIERS STREET, TURN LEFT JUWAY TAXI RANK), OFFLOAD, LOAD AND RETURN ALONG THE YE UP TO N3 AT HEIDELBERG. AT HEIDELBERG TURN RIGHT INTO D M2, PROCEED WITH M2 OFFRAMP INTO SIEMERT ROAD (M31),	
	COMMISSIONEF TURN LEFT INTO REVERSE.	O NOORD ŠTRĖET (JOHANNESBURG RAILWAY STAT	M9), TURN RIGH	IN RIGHT INTO NUGGET STREET, TURN RIGHT INTO F INTO DE VILLIERS STREET, TURN LEFT WANDERERS STREET, OFFLOAD, LOAD AND RETURN ALONG FORWARD ROUTE	
12.3	21004P21004R10047609 - DUNDEE TO PIETERMARITZBURG FROM DUNDEE TAXI RANK TURN RIGHT INTO SMITH STREET, PROCEED ALONG SMITH STREET, TURN RIGHT INTO VICTORIA STREET (R68), PROCEED ALONG VICTORIA STREET (R68), TURN RIGHT INTO KARL LANDMAN STREET, PROCEED ALONG KARL LANDMAN, TURN LEFT INTO R614, PROCEED ALONG R614, TURN LEFT INTO R602, FOLLOW R602 TO WASBANK, FOLLOW R602 TO WESSESNEK, FOLLOW R602 TO ELANDSLAAGTE, PROCEED ALONG R602, TURN LEFT INTO N602, FOLLOW N602 TO WASBANK, FOLLOW R602 TO WESSESNEK, FOLLOW R602 TO ELANDSLAAGTE, PROCEED ALONG R602, TURN LEFT INTO N11, FOLLOW N11 TO LADYSMITH, TURN LEFT INTO P32, TURN RIGHT INTO P325, PROCEED TO P544, PROCEED TO COLENSO, BYPASSING COLENSO, TURN LEFT INTO R103, PROCEED TO FRERE, TURN LEFT INTO N3, PROCEED WITH N3 TO PIETERMARITZBURG, TURN RIGHT AT BHAMBATHA (GREYTOWN R0AD) INTO CHURCH STREET, TURN LEFT INTO MASUKWANA (EAST STREET), TURN RIGHT INTO JABU NDLOVU (LOOP STREET), TURN RIGHT INTO BOSHOFF STREET, TURN LEFT INTO PIET-MARITZ STREET, TURN LEFT INTO PINE STREET TO CHURCH STREET TERMINAL NO1 (CHURCH/ PINE) (KPC0031).				
	JABU NDLOVU ( TERMINAL NO1	LOOP) STREET, RIGHT INTO BOSHOFF STREET, LEF (CHURCH / PINE) (KPC0031), AND RETURN INTO CHU	T INTO PIET- MA JRCH STREET, L	STREET, LEFT INTO MASUKWANA (EAST STREET), RIGHT INTO RITZ STREET, LEFT INTO PINE STREET, TO CHURCH STREET EFT INTO WEST STREET, RIGHT INTO BERG STREET, RIGHT INTO D PROCEED ALONG THE REMAINDER OF THE FORWARD ROUTE IN	
12.4	21004P2100BF1	0047596 - DUNDEE TO NKANDLA			
	PROCEED ALON INTO P50/3, PRO	NG VICTORIA STREET (R68), FOLLOW R68/R33, TURN DCEED ALONG P50/3 TO NKANDLA TAXI RANK, OFFL	<b>RIGHT INTO R6</b>	ITH STREET, TURN RIGHT INTO VICTORIA STREET (R68), 8 FOLLOW R68 TO NQUTHU, TURN RIGHT AT NQUTHU (R68), RIGHT RETURN ALONG THE FORWARD ROUTE IN REVERSE.	
12.5		0047597 - DUNDEE TO NQUTU			
	PROCEED ALON	NG VICTORIA STREET (R68), FOLLOW R68/R33, TURN	<b>RIGHT INTO R6</b>	ITH STREET, TURN RIGHT INTO VICTORIA STREET (R68), 8 FOLLOW R68 TO NQUTHU, TURN RIGHT AT NQUTHU (R68/P54), IK, OFFLOAD, LOAD AND ALONG THE FORWARD ROUTE IN	
	BETWEEN DUNI	P AND SETTING DOWN OF PASSENGERS ON THIS RO DEE TAXI ASSOCIATION AND NQUTHU TAXI ASSOCIA Y ONLY BE ALLOCATED TO THOSE MEMBERS AND V	TION DATED 20	CONDUCTED STRICTLY AND IN ACCORDANCE WITH AGREEMENT 06. 01. 03. IICH SPECIFICALLY APPLICATION HAVE BEEN MADE AND	
12.6	21004P2100F510	0047349 - DUNDEE TO DANNHAUSER			
	PROCEED ALON R621, PROCEED	NG VICTORIA STREET (R68), TURN INTO KARL LANDI	AN, PROCEED	ITH STREET, TURN RIGHT INTO VICTORIA STREET (R68), ALONG KARL LANDMAN STREET, FOLLOW R68 TURN RIGHT INTO , ACROSS THE BRIDGE INTO DANNHAUSER, TURN LEFT INTO MAIN IN ALONG THE FORWARD ROUTE IN REVERSE.	
12.7	21004P2100F610	0047346 - DUNDEE TO NEWCASTLE			
	PROCEED ALON INTO R621 PRO TO NEWCASTLE	NG VICTORIA STREET (R68), TURN RIGHT INTÓ KARL CEED ALONG R621 TO HATTINGSPRUIT, FOLLOW R6 E OFF RAMP, LEFT TO NEWCASTLE (ALLEN STREET)	LANDMAN STRE 21 TO DANNHAU , PROCEED ALC	ITH STREET, TURN RIGHT INTO VICTORIA STREET (R68), EET, PROCEED ALONG KARL LANDMAN, FOLLOW R68 TURN RIGHT ISER, FOLLOW R621 TO N11, TURN RIGHT INTO N11, FOLLOW N11 NG ALLEN STREET TURN LEFT INTO TERMINUS STREET, DFFLOAD, LOAD AND RETURN ALONG THE FORWARD ROUTE IN	

		transport	CAZETTE
200		transport Department:	GAZETTE
24		Transport	LGKZNG39-2020-JAN
	Source Source	Province of KwaZulu-Natal	REGION: ALL
12.8	21004P2100FF10	0047594 - DUNDEE TO LADYSMITH	
	PROCEED ALON R614, PROCEED N11 STRAIGHT RIGHT INTO ILLI CROWSHAW RC LADYSMITH TA	NG VICTORIA STREET (R68), TURN RIGHT INTO ) ALONG R614, TURN LEFT INTO R602, PROCEE TO NEWCASTLE ROAD, PROCEED ALONG NEW ING STREET TAXI RANK, OFFLOAD ONLY. PRO DAD, PROCEED ALONG CROWSHAW ROAD, ST KI RANK, OFFLOAD, LOAD AND RETURN ALONG	
12.9		0047595 - DUNDEE TO SITHEMBILE TOWNSHIP,	
	PROCEED ALON R614, PROCEED	NG VICTORIA STREET (R68), TURN RIGHT INTO	PROCEED ALONG SMITH STREET, TURN RIGHT INTO VICTORIA STREET (R68), KARL LANDMAN STREET, PROCEED ALONG KARL LANDMAN STREET, TURN LEFT INTO D BIGGAR STREET OR UITHOEK STREET, ACROSS MAIN STREET TO SITHEMBILE, IN REVERSE.
12.10	21004P2207CF0	0047599 - DUNDEE TO ANNIEVILLE	
	PROCEED ALON TURN RIGHT IN	TAXI RANK TURN RIGHT INTO SMITH STREET, NG VICTORIA STREET (R68), TURN RIGHT INTO TO R621 PROCEED ALONG R621 TO HATTINGS	PROCEED ALONG SMITH STREET, TURN RIGHT INTO VICTORIA STREET (R68), KARL LANDMAN STREET, PROCEED ALONG KARL LANDMAN STREET, FOLLOW R68 PRUIT, FOLLOW R621 TO DANNHAUSER, FOLLOW R621, TURN RIGHT INTO P38, NK, OFFLOAD, LOAD AND RETURN ALONG THE FORWARD ROUTE IN REVERSE.
	CONDITIONS: N	O PICK UP ALLOWED AT ANNIVILLE AS PER TH	E INSTRUCTION OF DUNDEE TAXI ASSOCIATION.
	PROCEED ALON STREET, PROCE	TAXI RANK TURN RIGHT INTO SMITH STREET, NG VICTORIA STREET (R68), TURN LEFT INTO E EED ALONG UNION STREET, TURN LEFT INTO /	PROCEED ALONG SMITH STREET, TURN RIGHT INTO VICTORIA STREET (R68), ROWNING STREET, PROCEED ALONG BROWNING STREET, TURN RIGHT INTO UNION RGYLL STREET, PROCEED ALONG ARGYLL STREET TO P272 FOLLOW P272 TO RETURN ALONG FORWARD ROUTE IN REVERSE.
12.11	2202DH21004R1	0050923 - DUNDEE TO DURBAN ALTERNATIVE	ROUTE
	MAIN ROAD (M3 MAIN ROAD M31 INTO J. S. MARV DUTCH ROAD (M (M4) TURN LEFT	11), TURN RIGHT INTO MOODLE STREET PINET 1, PROCEED WITH OLD MAIN ROAD, TURN RIGI VICK HIGHWAY (M13), PROCEED WITH J. S. MA M13), PROCEED WITH OLD DUTCH ROAD STRA F INTO ALBERT STREET, THEN UMGENI ROAD, URN AS PER RETURN ROUTE BELOW AND THE NAME OF RETURN ROUTE BELOW AND THE NAME OF THE NAME OF THE STREET,	OCEED WITH N3 TO CATO RIDGE, ALONG N3 OFF RAMP INTO M13, PROCEED WITH OLD DWN, AND OFFLOAD ONLY. PROCEED WITH MOODLE STREET, TURN RIGHT INTO OLD IT INTO STAPPLETON ROAD (M5) PROCEED WITH STAPPLETON ROAD (M5), TURN LEFT RWICK HIGHWAY (M13) ONRAMP, INTO N3, PROCEED WITH N3 OFFRAMP INTO OLD GHT INTO ALICE STREET, OFFLOAD ONLY AT YMCA. PROCEED WITH ALICE STREET TURN LEFT INTO CRABBLE STREET, TURN LEFT INTO OSBORNE STREET, OFFLOAD AND REMAINDER OF THE FORWARD ROUTE IN REVERSE.
	FROM DUNDEE GREYTOWN, PR GREYTOWN RO ROAD (M31), PR STREET, TURN STAPPLETON R N3 OFFRAMP IN WITH ALICE STF	TAXI RANK FOLLOW THE SAME ROUTE UP TO ROCEED TO NEW HANOVER, AND PROCEED TO AD TO ONRAMP TO N3, PROCEED WITH N3, BY ROCEED WITH OLD MAIN ROAD (M31), TURN RIC RIGHT INTO OLD MAID ROAD (M31), PROCEED OAD (M5), TURN LEFT INTO J. S. MARWICK HIG ITO OLD DUTCH ROAD (M13), PROCEED WITH ( REET (M4) TURN LEFT INTO ALBERT STREET, T ZET TO OSBORNE TAXI RANK, OFFLOAD AND L	POMEROY, PROCEED TO TUGELA FERRY, PROCEED TO KEATS DRIFT, PROCEED TO PIETERMARITZBURG, ENTERING ALONG NEW GREYTOWN ROAD, PROCEED WITH NEW PASS CATO RIDGE, PROCEED ALONG N3- OFF RAMP INTO M13, LEFT INTO OLD MAIN HIT INTO MODDLE STREET PINETOWN, OFFLOAD ONLY, PROCEED WITH MOODLE WITH OLD MAIN ROAD M31, TURN RIGHT INTO STAPPLETON ROAD (M5) PROCEED WITH HWAY (M13), PROCEED WITH J. S. MARWICK HIGHWAY (M13), INTO N3, PROCEED WITH OLD DUTCH ROAD STRAIGHT INTO ALICE STREET, OFFLOAD ONLY AT YMCA. PROCEED HEN INTO UMGENI ROAD, TURN LEFT INTO CRABBLE STREET, TURN LEFT INTO DAD AND RETURN AS PER RETURN ROUTE AND THE REMAINDER OF THE FORWARD
	CONDITIONS/RE PERMITTED ON RETURN ROUTE	ESTRICTIONS NO PICKING UP OF PASSENGERS THE RETURN JOURNEY BETWEEN DUNDEE A E FROM DURBAN TO DUNDEE FROM OSBOURN ET, CANONGATE ROAD, INTO THE WESTERN F	S IS ALLOWED ON THE FORWARD JOURNEY, NO SETTING DOWN OF PASSENGERS IS ND DURBAN. E STREET TAXI RANK INTO FIRST AVENUE JOIN EPSON ROAD, UMGENI ROAD INTO REEWAY (N3) AND PROCEED ALONG N3 AND THE REMAINDER OF THE FORWARD
12.12	2207BP2207BP0	0050946 - DUNDEE TO SIBONGILE TOWNSHIP	
	VICTORIA STRE		PROCEED ALONG SMITH STREET, PROCEED ALONG SMITH STREET, TURN RIGHT INTO AND PROCEED ALONG CORNHILL STREET STRAIGHT INTO SIBONGILE. OFFLOAD, LOAD
12.13	2207BP2207BP0	0050947 - DUNDEE TO RORKE'S DRIFT (VIA BO	N DOU/DE WAAL).
	PROCEED ALON	NG VICTORIA STREET (R68), TURN LEFT INTO V	PROCEED ALONG SMITH STREET, TURN RIGHT INTO VICTORIA STREET (R68), /ILSON STREET (R33), PROCEED ALONG WILSON STREET, FOLLOW R33, TURN LEFT /RIFT, SHIYANE MISSION, OFF LOAD, LOAD AND RETURN ALONG THE FORWARD ROUTE
12.14	2207BP2207BP0	0050948 - DUNDEE TO WASBANK	
	ALONG VICTOR		EED ALONG SMITH STREET, TURN RIGHT INTO VICTORIA STREET (R68), PROCEED ONG P33-2 TO WASBANK, PROCEED ALONG P33-2, TURN LEFT INTO STATION STREET, FORWARD ROUTE IN REVERSE.
12.15	2207BP2207BP0	0050950 - DUNDEE TO VRYHEID	
	WITH R68/33 BE RANK, OFFLOAD CRESCENT, TUP CRESCENT, PR	COMING R33, PROCEED WITH R33(P34-3) TO V D ONLY. FROM VRYHEID TAXI RANK TURN LEF RN LEFT INTO RAILWAY STATION TAXI RANK, A	PROCEED ALONG SMITH STREET, TURN LEFT INTO VICTORIA STREET (R68), PROCEED RYHEID TOWN STRAIGHT INTO CHURCH STREET, TURN RIGHT INTO VRYHEID TAXI <sup>7</sup> INTO CHURCH STREET, PROCEED ALONG CHURCH STREET STRAIGHT INTO STRETCH ND OFFLOAD ONLY. FROM RAILWAY STATION TAXI RANK TURN RIGHT INTO STRECH ITO VRYHEID TAXI RANK, LOAD ONLY AND RETURN ALONG CHURCH STREET, INTO R33 DUTE IN REVERSE
12.16	2207BP2207BP0	0050958 - DUNDEE TO DUNDEE HOSPITAL	
	VICTORIA STRE		PROCEED ALONG SMITH STREET, PROCEED ALONG SMITH STREET, TURN RIGHT INTO EET, PROCEED STRAIGHT INTO DUNDEE HOSPITAL, OFFLOAD, LOAD AND RETURN

		<b>transport</b> Department: Transport Province of KwaZulu-Nata	1	GAZETTE LGKZNG39-2020-JAN REGION: ALL
12.17	FROM DUNDEE			REET, TURN RIGHT INTO VICTORIA STREET (R68), AND
12.18	2207BP2207BP0 FROM DUNDEE RIGHT INTO HAJ WITH HAJEE JAI COMMERCIAL S	0050962 - DUNDEE TO PEACEVALE/FC TAXI RANK TURN RIGHT INTO SMITH IEE JAMAL STREET, PROCEED ALONG MAL STREET INTO FORESTDALE, OFF	DRESTDALE STREET, PROCEED ALONG SMITH STF 3 HAJEE JAMAL STREET, AND TURN R 'LOAD, LOAD. FROM FORESTDALE TUP EET, PROCEED ALONG WILSON STREE	REET, TURN RIGHT INTO VICTORIA STREET (R68), TURN IGHT INTO PEACEVALE, OFLOAD AND LOAD. PROCEED RN RIGHT INTO COMMERCIAL STREET, PROCEED ALONG IT, TURN RIGHT INTO VICTORIA STREET (R68), PROCEED
12.19	FROM DUNDEE INTO BROWNING RIGHT INTO UNI	G STREET, AND PROCEED ALONG BR ON STREET, PROCEED ALONG UNIO	STREET, PROCEED ALONG SMITH STR OWNING STREET STRAIGHT INTO MPA	REET, TURN LEFT INTO VICTORIA STREET (R68), TURN LEFT ATI ROAD, OFFLOAD, LOAD. FROM MPATI ROAD TURN DMAN STREET TO PICK N PAY CENTRE, OFFLOAD, LOAD. IPAR, OFFLOAD, LOAD.
12.20	FROM DUNDEE PROCEED ALON BABANANGO, FO EMPANGENI (R3	IG VICTORIA STREET (R68), FOLLOW DLLOW R68 UP TO R34, TURN RIGHT	R68/R33, TURN RIGHT INTO R68, FOLL INTO R34, FOLLOW R34 TO MELMOTH, GENI, STRAIGHT INTO MAIN ROAD, TU	REET, TURN RIGHT INTO VICTORIA STREET (R68), OW R68 TO NQUTHU, PROCEED ALONG R68 TO FOLLOW R34 TO NKWALENI, TURN LEFT TOWARDS RN RIGHT INTO WEIGHTMAN STREET TAXI RANK,
	ALONG VICTORI (R34), INTO R66 FOLLOW R34 TC	A STREET (R68), FOLLOW R68/R33 TC , AND PROCEED TO ULUNDI TAXI RAI ) NKWALENI, TURN LEFT TOWARDS E	O VRYHEID, TURN RIGHT INTO VRYHEI NK, OFFLOAD ONLY. FROM ULUNDI TA	REET, TURN LEFT INTO VICTORIA STREET (R68), PROCEED D BYPASS (R34) PROCEED ALONG R34 TOWARDS ULUNDI XI RANK RETURN TO R34, FOLLOW R34 TO MELMOTH, 34 TO EMPANGENI STRAIGHT INTO MAIN ROAD, TURN ORWARD ROUTE IN REVERSE.
12.21	(R68), PROCEED	ALONG VICTORIA STREET, LEFT INT	O WILSON STREET (R33), PROCEED A	SMITH STREET, TURN RIGHT INTO VICTORIA STREET LONG WILSON STREET, FOLLOW R33 TO HELPMEKAAR, ERRY TAXI RANK AND RETURN ALONG ROUTE IN
12.22	FROM DUNDEE	33 - DUNDEE TO STRATHFORD FARM TAXI RANK TURN RIGHT INTO SMITH ARM AND RETURN WITH PASSENGEF		LEFT INTO COMMERCIAL STREET FOLLOW R33 TO

No. 2163 217

	transport Department: Transport Province of KwaZulu-Natal		<b>GAZETTE</b> LGKZNG39-2020-JAN REGION: ALL
1) 3)	Application Number: APP0120746 Applicant: M GUMBI ID NO. 3908095164084 Association: DUNDEE TRANSPORT ASSOCIATION	2) 4)	Gazette Number: LGKZNG39-2020-JAN Applicant Address: P.O BOX 1264 DUNDEE KWAZULU-NATAL
5)	Existing Licence Holder: NOT APPLICABLE ID NO. NOT APPLICABLE	6)	3000 Existing Licence Holder Address: NOT APPLICABLE
7)	Type of application: NEW OPERATING LICENCE	8)	Operating Licence Number: NOTAVAILABLE
9)	Vehicle Type: MINIBUS	10)	1 X 15 (SEATED) + 0 (STANDING)
11)	Region: UMZINYATHI	10)	
12.1	21004P21003Q10047348 - DUNDEE TO POMEROY (VIA HELPMEKAAR)		
	FROM DUNDEE TAXI RANK TURN RIGHT INTO SMITH STREET, PROCE PROCEED ALONG VICTORIA STREET, LEFT INTO WILSON STREET (R3 R33 TO POMEROY, TURN INTO SHEPSTONE STREET, PROCEED ALON ALONG THE FORWARD ROUTE IN REVERSE.	3), PROCEED	ALONG WILSON STREET, FOLLOW R33 TO HELPMEKAAR, FOLLOW
12.2	21004P21004Q00047605 - DUNDEE TO JOHANNESBURG:		
	ALTERNATIVE ROUTE 1: FROM DUNDEE TAXI RANK TURN PROCEED A JOHANNESBURG, TURN RIGHT INTO M2, PROCEED WITH M2 OFFRAM STREET, PROCEED WITH END STREET OFFRAMP INTO ANDERSON GS STREET, TURN LEFT INTO COMMISSIONER STREET (R24), TURN RIGH INTO WANDERERS STREET, TURN LEFT INTO NOORD STREET (JOHAN FORWARD ROUTE IN REVERSE. ALTERNATIVE ROUTE 2: RFOM DUNDEE TAXI RANK PROCEED AS PEF N3 TOWARDS JOHANNESBURG, FOLLOW N3 TO JOHANNESBURG, TU PROCEED WITH SIEMERT ROAD, INTO END STREET, INTO ANDERSON COMMISSIONER STREET (R24), TURN RIGHT INTO RISSIK STREET (MS TURN LEFT INTO NOORD STREET (JOHANNESBURG RAILWAY STATIO REVERSE.	IP INTO SIEME TREET, PROCE IT INTO RISSIK NNESBURG RA R ROUTE ABOV RN RIGHT INT( STREET, TUR ), TURN RIGH	RT ROAD (M31), PROCEED WITH SIEMERT ROAD, INTO END EED WITH ANDERSON STREET, TURN RIGHT INTO NUGGET STREET (M9), TURN RIGHT INTO DE VILLIERS STREET, TURN LEFT NUWAY TAXI RANK), OFFLOAD, LOAD AND RETURN ALONG THE /E UP TO N3 AT HEIDELBERG. AT HEIDELBERG TURN RIGHT INTO D M2, PROCEED WITH M2 OFFRAMP INTO SIEMERT ROAD (M31), RN RIGHT INTO NUGGET STREET, TURN RIGHT INTO I INTO DE VILLIERS STREET, TURN LEFT WANDERERS STREET,
12.3	21004P21004R10047609 - DUNDEE TO PIETERMARITZBURG FROM DUNDEE TAXI RANK TURN RIGHT INTO SMITH STREET, PROCE PROCEED ALONG VICTORIA STREET (R68), TURN RIGHT INTO KARL L PROCEED ALONG R614, TURN LEFT INTO R602, FOLLOW R602 TO WA PROCEED ALONG R602, TURN LEFT INTO R602, FOLLOW N11 TO LADY PROCEED TO COLENSO, BYPASSING COLENSO, TURN LEFT INTO R10 PIETERMARITZBURG, TURN RIGHT AT BHAMBATHA (GREYTOWN ROA RIGHT INTO JABU NDLOVU (LOOP STREET), TURN RIGHT INTO BOSHC STREET TO CHURCH STREET TERMINAL NO1 (CHURCH/ PINE) (KPC00	ANDMAN STRE SBANK, FOLLC SMITH, TURN L 03, PROCEED 1 D) INTO CHUR OFF STREET, T	EET, PROCEED ALONG KARL LANDMAN, TURN LEFT INTO R614, JW R602 TO WESSESNEK, FOLLOW R602 TO ELANDSLAAGTE, LEFT INTO P32, TURN RIGHT INTO P325, PROCEED TO P544, ITO FRERE, TURN LEFT INTO N3, PROCEED WITH N3 TO CH STREET, TURN LEFT INTO MASUKWANA (EAST STREET), TURN
	ALTERNATIVE: NEW GREYTOWN ROAD LEFT INTO BHAMBATHA (GREYTOWN ROAD) JABU NDLOVU (LOOP) STREET, RIGHT INTO BOSHOFF STREET, LEFT TERMINAL NO1 (CHURCH / PINE) (KPC0031), AND RETURN INTO CHUR EAST STREET, LEFT INTO CHURCH STREET BECOMING OLD GREYTO REVERSE.	INTO PIET- MA CH STREET, L	RITZ STREET, LEFT INTO PINE STREET, TO CHURCH STREET EFT INTO WEST STREET, RIGHT INTO BERG STREET, RIGHT INTO
12.4	21004P2100BF10047596 - DUNDEE TO NKANDLA		
	FROM DUNDEE TAXI RANK TURN RIGHT INTO SMITH STREET, PROCE PROCEED ALONG VICTORIA STREET (R68), FOLLOW R68/R33, TURN R INTO P50/3, PROCEED ALONG P50/3 TO NKANDLA TAXI RANK, OFFLOA	RIGHT INTO R6	8 FOLLOW R68 TO NQUTHU, TURN RIGHT AT NQUTHU (R68), RIGHT
12.5	21004P2100BF10047597 - DUNDEE TO NQUTU		
	FROM DUNDEE TAXI RANK TURN RIGHT INTO SMITH STREET, PROCE PROCEED ALONG VICTORIA STREET (R68), FOLLOW R68/R33, TURN R ACROSS P54 INTO P36/2, PROCEED ALONG P36/2 TURN LEFT INTO NO REVERSE.	RIGHT INTO R6	8 FOLLOW R68 TO NQUTHU, TURN RIGHT AT NQUTHU (R68/P54),
	CONDITIONS / RESTRICTIONS THE PICKING UP AND SETTING DOWN OF PASSENGERS ON THIS ROL BETWEEN DUNDEE TAXI ASSOCIATION AND NQUTHU TAXI ASSOCIAT THE ROUTE MAY ONLY BE ALLOCATED TO THOSE MEMBERS AND VE APPROVED BY THE BOARD.	ION DATED 20	06. 01. 03.
12.6	21004P2100F510047349 - DUNDEE TO DANNHAUSER		
	FROM DUNDEE TAXI RANK TURN RIGHT INTO SMITH STREET, PROCE PROCEED ALONG VICTORIA STREET (R68), TURN INTO KARL LANDMA R621, PROCEED ALONG R621 TO HATTINGSPRUIT, FOLLOW R621 TO I STREET (R204) AND PROCEED TO DANNHAUSER TAXI RANK, OFF LOA	N, PROCEED / DANNHAUSER	ALONG KARL LANDMAN STREET, FOLLOW R68 TURN RIGHT INTO , ACROSS THE BRIDGE INTO DANNHAUSER, TURN LEFT INTO MAIN
12.7	21004P2100F610047346 - DUNDEE TO NEWCASTLE		
	FROM DUNDEE TAXI RANK TURN RIGHT INTO SMITH STREET, PROCE PROCEED ALONG VICTORIA STREET (R68), TURN RIGHT INTO KARL L INTO R621 PROCEED ALONG R621 TO HATTINGSPRUIT, FOLLOW R62' TO NEWCASTLE OFF RAMP, LEFT TO NEWCASTLE (ALLEN STREET), I PROCEED ALONG TERMINUS STREET, TURN RIGHT INTO NEWCASTLI REVERSE.	ANDMAN STRE 1 TO DANNHAU PROCEED ALO	EET, PROCEÉD ALONG KARL LANDMAN, FOLLOW RÓ8 TÚRN RIGHT ISER, FOLLOW R621 TO N11, TURN RIGHT INTO N11, FOLLOW N11 NG ALLEN STREET TURN LEFT INTO TERMINUS STREET,

		transport	GAZETTE
- QL		Department:	LGKZNG39-2020-JAN
		Transport Province of KwaZulu-Nata	REGION: ALL
	AND		
12.8		0047594 - DUNDEE TO LADYSMITH	
	PROCEED ALON R614, PROCEED N11 STRAIGHT RIGHT INTO ILLI CROWSHAW RC	NG VICTORIA STREET (R68), TURN RIG ) ALONG R614, TURN LEFT INTO R602, TO NEWCASTLE ROAD, PROCEED ALC ING STREET TAXI RANK, OFFLOAD ON DAD, PROCEED ALONG CROWSHAW R	STREET, PROCEED ALONG SMITH STREET, TURN RIGHT INTO VICTORIA STREET (R68), iHT INTO KARL LANDMAN STREET, PROCEED ALONG KARL LANDMAN STREET, TURN LEFT INTO PROCEED ALONG R602, TURN LEFT INTO N11, FOLLOW N11 TO LADYSMITH, PROCEED ALONG NG NEWCASTLE ROAD, TURN LEFT INTO WILLIS STREET, PROCEED WILLIS STREET, TURN LY. PROCEED ALONG ILLING STREET, TURN RIGHT INTO ALFRED STREET, TURN LEFT INTO OAD, STRAIGHT INTO LYELL ROAD, PROCEED ALONG LYELL ROAD, AND TURN LEFT INTO N ALONG THE FORWARD ROUTE IN REVERSE.
12.9	21004P2207CF0	0047599 - DUNDEE TO ANNIEVILLE	
	PROCEED ALON TURN RIGHT IN	TAXI RANK TURN RIGHT INTO SMITH S NG VICTORIA STREET (R68), TURN RIG TO R621 PROCEED ALONG R621 TO HA	STREET, PROCEED ALONG SMITH STREET, TURN RIGHT INTO VICTORIA STREET (R68), IHT INTO KARL LANDMAN STREET, PROCEED ALONG KARL LANDMAN STREET, FOLLOW R68 ATTINGSPRUIT, FOLLOW R621 TO DANNHAUSER, FOLLOW R621, TURN RIGHT INTO P38, E TAXI RANK, OFFLOAD, LOAD AND RETURN ALONG THE FORWARD ROUTE IN REVERSE.
			S PER THE INSTRUCTION OF DUNDEE TAXI ASSOCIATION.
	PROCEED ALON STREET, PROCE	TAXI RANK TURN RIGHT INTO SMITH 3 NG VICTORIA STREET (R68), TURN LEF EED ALONG UNION STREET, TURN LEI	STREET, PROCEED ALONG SMITH STREET, TURN RIGHT INTO VICTORIA STREET (R68), TT INTO BROWNING STREET, PROCEED ALONG BROWNING STREET, TURN RIGHT INTO UNION TT INTO ARGYLL STREET, PROCEED ALONG ARGYLL STREET TO P272 FOLLOW P272 TO DAD AND RETURN ALONG FORWARD ROUTE IN REVERSE.
12.10	2202DH21004R1	0050923 - DUNDEE TO DURBAN ALTER	RNATIVE ROUTE
	MAIN ROAD (M3) MAIN ROAD M33 INTO J. S. MARV DUTCH ROAD (M (M4) TURN LEFT LOAD AND RETT ALTERNATIVE JE GREYTOWN, PF GREYTOWN, PF GREYTOWN, PF GREYTOWN, PS TREET, TURN STAPPLETON R N3 OFFRAMP IN WITH ALICE STR ROUTE IN REVE CONDITIONS/RE PERMITTED ON RETURN ROUTE	11), TURN RIGHT INTO MOODLE STREE 1, PROCEED WITH OLD MAIN ROAD, TI WICK HIGHWAY (M13), PROCEED WITH M13), PROCEED WITH OLD DUTCH ROA FINTO ALBERT STREET, THEN UMGEN URN AS PER RETURN ROUTE BELOW. ROUTE TAXI RANK FOLLOW THE SAME ROUT ROCEED TO NEW HANOVER, AND PRO NO TO ONRAMP TO N3, PROCEED WITH ROCEED WITH OLD MAIN ROAD (M31), FI COCEED WITH OLD MAIN ROAD (M31), RIGHT INTO OLD MAID ROAD (M31), RIGHT INTO OLD MAID ROAD (M31), RIGHT INTO OLD MAID ROAD (M31), RECT (M4) TURN LEFT INTO ALBERT S ZET TO OSBORNE TAXI RANK, OFFLOA STRE. STRICTIONS NO PICKING UP OF PASS THE RETURN JOURNEY BETWEEN DU E FROM DURBAN TO DUNDEE FROM O	IE N3, PROCEED WITH N3 TO CATO RIDGE, ALONG N3 OFF RAMP INTO M13, PROCEED WITH OLD TO PINETOWN, AND OFFLOAD ONLY. PROCEED WITH MOODLE STREET, TURN RIGHT INTO OLD JRN RIGHT INTO STAPPLETON ROAD (M5) PROCEED WITH STAPPLETON ROAD (M5), TURN LEFT J. S. MARWICK HIGHWAY (M13) ONRAMP, INTO N3, PROCEED WITH N3 OFFRAMP INTO OLD AD STRAIGHT INTO ALICE STREET, OFFLOAD ONLY AT YMCA. PROCEED WITH ALICE STREET II ROAD, TURN LEFT INTO CRABBLE STREET, TURN LEFT INTO OSBORNE STREET, OFFLOAD AND AND THE REMAINDER OF THE FORWARD ROUTE IN REVERSE. E UP TO POMEROY, PROCEED TO TUGELA FERRY, PROCEED TO KEATS DRIFT, PROCEED TO CEED TO PIETERMARITZBURG, ENTERING ALONG NEW GREYTOWN ROAD, PROCEED WITH NEW TH N3, BYPASS CATO RIDGE, PROCEED ALONG N3- OFF RAMP INTO M13, LEFT INTO OLD MAIN TURN RIGHT INTO MODDLE STREET PINETOWN, OFFLOAD ONLY. PROCEED WITH MOODLE SOCCEED WITH OLD MAIN ROAD M31, TURN RIGHT INTO STAPPLETON ROAD (M5) PROCEED WITH WICK HIGHWAY (M13), PROCEED WITH J. S. MARWICK HIGHWAY (M13), INTO N3, PROCEED WITH D WITH OLD DUTCH ROAD STRAIGHT INTO ALICE STREET, OFFLOAD ONLY AT YMCA. PROCEED D AND AND RETURN AS PER RETURN ROUTE AND THE REMAINDER OF THE FORWARD SENGERS IS ALLOWED ON THE FORWARD JOURNEY, NO SETTING DOWN OF PASSENGERS IS INDEE AND DURBAN. INDEE AND DURBAN. ISBOURNE STREET TAXI RANK INTO FIRST AVENUE JOIN EPSON ROAD, UMGENI ROAD INTO ISTERN FREEWAY (N3) AND PROCEED ALONG N3 AND THE REMAINDER OF THE FORWARD
12.11	2207BP2207BP0	0050946 - DUNDEE TO SIBONGILE TO	WNSHIP
	VICTORIA STRE		STREET, PROCEED ALONG SMITH STREET, PROCEED ALONG SMITH STREET, TURN RIGHT INTO STREET, AND PROCEED ALONG CORNHILL STREET STRAIGHT INTO SIBONGILE. OFFLOAD, LOAD RSE.
12.12	2207BP2207BP0	0050947 - DUNDEE TO RORKE'S DRIFT	(VIA BON DOU/DE WAAL).
	PROCEED ALON	NG VICTORIA STREET (R68), TURN LEF	STREET, PROCEED ALONG SMITH STREET, TURN RIGHT INTO VICTORIA STREET (R68), IT INTO WILSON STREET (R33), PROCEED ALONG WILSON STREET, FOLLOW R33, TURN LEFT RORKE DRIFT, SHIYANE MISSION, OFF LOAD, LOAD AND RETURN ALONG THE FORWARD ROUTE
12.13	2207BP2207BP0	0050948 - DUNDEE TO WASBANK	
	ALONG VICTOR	IA STREET (R68), FOLLOW P33-2, PRO	T, PROCEED ALONG SMITH STREET, TURN RIGHT INTO VICTORIA STREET (R68), PROCEED CEED ALONG P33-2 TO WASBANK, PROCEED ALONG P33-2, TURN LEFT INTO STATION STREET, ING THE FORWARD ROUTE IN REVERSE.
12.14	2207BP2207BP0	0050950 - DUNDEE TO VRYHEID	
	WITH R68/33 BE RANK, OFFLOAD CRESCENT, TUP CRESCENT, PRO	COMING R33, PROCEED WITH R33(P3 D ONLY. FROM VRYHEID TAXI RANK TU RN LEFT INTO RAILWAY STATION TAXI	STREET, PROCEED ALONG SMITH STREET, TURN LEFT INTO VICTORIA STREET (R68), PROCEED 4-3) TO VRYHEID TOWN STRAIGHT INTO CHURCH STREET, TURN RIGHT INTO VRYHEID TAXI JRN LEFT INTO CHURCH STREET, PROCEED ALONG CHURCH STREET STRAIGHT INTO STRETCH RANK, AND OFFLOAD ONLY, FROM RAILWAY STATION TAXI RANK TURN RIGHT INTO STRECH RIGHT INTO VRYHEID TAXI RANK, LOAD ONLY AND RETURN ALONG CHURCH STREET, INTO R33 WARD ROUTE IN REVERSE
12.15		0050958 - DUNDEE TO DUNDEE HOSP	
	VICTORIA STRE ALONG FORWA	ET (R68), TURN LEFT INTO CORPORA RD ROUTE IN REVERSE.	STREET, PROCEED ALONG SMITH STREET, PROCEED ALONG SMITH STREET, TURN RIGHT INTO TION STREET, PROCEED STRAIGHT INTO DUNDEE HOSPITAL, OFFLOAD, LOAD AND RETURN
12.16		0050960 - DUNDEE TO STRATHMORE	
			STREET, PROCEED ALONG SMITH STREET, TURN RIGHT INTO VICTORIA STREET (R68), AND ID RETURN ALONG FORWARD ROUTE IN REVERSE.

		transport Department: Transport Province of KwaZulu-Nata	al	GAZETTE LGKZNG39-2020-JAN REGION: ALL
12.17	FROM DUNDEE RIGHT INTO HAJ WITH HAJEE JAN COMMERCIAL S	EE JAMAL STREET, PROCEED ALON MAL STREET INTO FORESTDALE, OFF	STREET, PROCEED ALONG SMITH STREET, TURN G HAJEE JAMAL STREET, AND TURN RIGHT INTO P "LOAD, LOAD, FROM FORESTDALE TURN RIGHT IN" EET, PROCEED ALONG WILSON STREET, TURN RIG	EACEVALE, OFFLOAD AND LOAD. PROCEED TO COMMERCIAL STREET, PROCEED ALONG
12.18	2207BP2207BP00050963 - DUNDEE TO PEACEVALE / FORESTDALE FROM DUNDEE TAXI RANK TURN RIGHT INTO SMITH STREET, PROCEED ALONG SMITH STREET, TURN LEFT INTO VICTORIA STREET (R68), TURN LEFT INTO BROWNING STREET, AND PROCEED ALONG BROWNING STREET STRAIGHT INTO MPATI ROAD, OFFLOAD, LOAD, FROM MPATI ROAD TURN RIGHT INTO UNION STREET, PROCEED ALONG UNION STREET, TURN LEFT INTO KARL LANDMAN STREET TO PICK N PAY CENTRE, OFFLOAD, LOAD. PROCEED ALONG KARL LANDMAN STREET. TURN LEFT INTO BEACONSFIELD STREET TO SPAR. OFFLOAD, LOAD.			FFLOAD, LOAD. FROM MPATI ROAD TURN ET TO PICK N PAY CENTRE, OFFLOAD, LOAD.
12.19	FROM DUNDEE PROCEED ALON BABANANGO, FC EMPANGENI (R3 OFFLOAD, LOAD ALTERNATIVE FROM DUNDEE ALONG VICTORI (R34), INTO R66 FOLLOW R34 TC	IG VICTORIA STREET (R68), FOLLOW DLLOW R68 UP TO R34, TURN RIGHT 4), PROCEED ALONG R34 TO EMPAN AND RETURN ALONG THE FORWAR TAXI RANK TURN RIGHT INTO SMITH A STREET (R68), FOLLOW R68/R33 T , AND PROCEED TO ULUNDI TAXI RA NKWALENI, TURN LEFT TOWARDS E	STREET, PROCEED ALONG SMITH STREET, TURN R68/R33, TURN RIGHT INTO R68, FOLLOW R68 TO I INTO R34, FOLLOW R34 TO MELMOTH, FOLLOW R3 GENI, STRAIGHT INTO MAIN ROAD, TURN RIGHT IN D ROUTE IN REVERSE. STREET, PROCEED ALONG SMITH STREET, TURN O VRYHEID, TURN RIGHT INTO VRYHEID BYPASS (F NK, OFFLOAD ONLY, FROM ULUNDI TAXI RANK RET SMPANGENI (R34), PROCEED ALONG R34 TO EMPAJ JAD, LOAD AND RETURN ALONG THE FORWARD R	NQUTHU, PROCEED ALONG R68 TO 4 TO NKWALENI, TURN LEFT TOWARDS TO WEIGHTMAN STREET TAXI RANK, LEFT INTO VICTORIA STREET (R68), PROCEED 334) PROCEED ALONG R34 TOWARDS ULUNDI FURN TO R34, FOLLOW R34 TO MELMOTH, NGENI STRAIGHT INTO MAIN ROAD, TURN
12.20	FROM DUNDEE	33 - DUNDEE TO STRATHFORD FARM TAXI RANK TURN RIGHT INTO SMITH ARM AND RETURN WITH PASSENGEI	STREET, FROM SMITH STREET TURN LEFT INTO C	OMMERCIAL STREET FOLLOW R33 TO

No.	transport Department: Transport Province of KwaZulu-Natal		GAZETTE LGKZNG39-2020-JAN REGION: ALL
1)	Application Number: APP0120769	2)	Gazette Number: LGKZNG39-2020-JAN
3)	Applicant: SC GWALA ID NO. 7405055455087 Association: MALUKAZI TAXI ASSOCIATION	4)	Applicant Address: B 3389 LOVU T/SHIP ILOVU AMANZIMTOTI KWA-ZULU NATAL 4126
5)	Existing Licence Holder: RM NGCAMU ID NO. 6507155321084	6)	Existing Licence Holder Address: 1009 KWAMAKHUTHA AMANZIMTOTI 4126
7)	Type of application: NORMAL TRANSFER	8)	Operating Licence Number: LGKZN1203001512
9)	Vehicle Type: MINIBUS	10)	1 X 14 (SEATED) + 0 (STANDING)
11)	Region: NINGIZMU 2		
12.1	2206QE2209WC00049624 - FROM THE TAXI RANK, CORNER OF LOTU NEAR THE INTERSECTION WITH ROADS 6,5,4,3 AND 2 AND PROCEE ALEXANDRA AVENUE, LEFT INTO RANK C NEAR REDBRO CENTRE, ALONG THE SAME ROUTE IN REVERSE.	D ALONG POSTL	IM ROAD, RIGHT INTO M35 LEFT INTO OLD MAIN ROAD, LEFT INTO
12.2	2209WC2209WC00049625 - ISIPINGO TO ISIPINGO FROM THE TAXI RANK ON ROAD 2456, NEAR EZIMBOKODWENI RIVER, ALONG ROADS 2456, LEFT INTO ROAD 2462, PICKING UP AT DESIGNATED TAXI STOPS, PROCEED ALONG 2456, NEASING ROADS 2464, 2462, EMAFEYZINI PRIMARY SCHOOL, 2456 AND 2403. TURN RIGHT INTO ROAD 2403 AND PROCEED TO PICK NEAR ROAD 2430, TURN LEFT INTO ROAD 2455, RIGHT INTO 2472 AND PROCEED PASSING ROADS 2403 INTO 2472 INTO 2474 PASSING 2475 AND CONTINUE ALONG 2474 TO SOUTH SPINAL ROAD. TURN RIGHT INTO SOUTH SPINAL ROAD, LEFT INTO MR 80, PICKING UP NEAR ROAD 2448 AND M35, TURN LEFT INTO M35 AND PICK UP AT TAXI STOP ON M 35 AND PROCEED ALONG M35, PICK UP NEAR ROAD 2103 (NEAR SHELL GARAGE) AND PROCEED PASSING ROAD 108042, PASSING THE POWER STATION, LEFT AT THE FIRST ROBOT INTO OLD MAIN ROAD (ISIPINGO), LEFT AT SECOND ROBOT INTO ALEXANDRA AVENUE AND PROCEED ALONG ALEXANDRA AVENUE TO RANK C IN ISIPINGO (NEAR REDBRO CENTRE). AND RETURN ALONG THE SAME ROUTE IN REVERSE.		
12.3	2206QE21004R00049626 - PHILANI VALLEY TO DURBAN FROM PHILANI VALLEY TO M35 TURN RIGHT INTO JEFFELS ROAD, O WITH PROSPECTON ROAD AND TURN RIGHT INTO N2, AND PROCEI LEFT INTO FIELD STREET, INTO QUEEN STREET AND PROCEED TO INTO LEOPOLD STREET, LEFT INTO MARKET ROAD, DIRECT INTO T FORWARD ROUTE IN REVERSE.	ED LEFT INTO M4 RANK 104. FROM	(INKOSI ALBERT LUTHULI), TURN RIGHT INTO WEST STREET, I QUEEN STREET TAXI RANK, RIGHT INTO ALBERT STREET, LEFT

9		Department: Transport				LGKZNG39-2	
	ALISTITUTE SUIT	Province of Kwa	Zulu-Natal			REGION: ALL	
)	Application Num	ber: APP0120771		2)	Gazette N	umber: LGKZNG39-2020	-JAN
)	Applicant: SENZ ID NO. 84090860 Association: MA	15083	ND TUGELA TAXI O.A	4)	Applicant 37 PATRY MANDENI 4490	'S ROAD	
)	Existing Licence ID NO. NOT APP	Holder: NOT APPLIC. LICABLE	ABLE	6)		<b>icence Holder Address:</b> LICABLE	
)	Type of applicati Vehicle Type: Mi	on: NEW OPERATING	LICENCE	8) 10)		I <b>Licence Number:</b> NOTA EATED) + 0 (STANDING)	VAILABLE
) 1)	Region: ILEMBE	NIBUS		10)	1 X 13 (3L	ATED) + 0 (STANDING)	
2.1	FROM MANDENI LEFT TO P459 AN NOTE: TO ALL RO	ID THEN TURN RIGHT AI	ND IMMEDIATE LEFT TO	MANDENI TAXI RA	NK.	G KHENANA, AND RETURN ( PICKING AND SETTING DO)	
2.2	FROM MANDENI CLINIC .PASS NY NOTE: TO ALL RO	ONI UNTIL REACHING V	UTHA AND RETURN BAC	CK WITH P459 TO M	/ANDENI TAXI	AMED ROAD, TURN RIGHT T RANK. PICKING AND SETTING DO	
2.3	FROM MANDENI UNNAMED ROAD	LEFT TO P458 LEFT TO DADS THATHAVE BEEN I	159, AND RIGHT TO ROA P569 AND RETURN TO N	MANDENI TAXI RA	NK ON THE SA	D AND REACH INDIAN VILL ME ROUTE. PICKING AND SETTING DOV	
2.4	FROM MANDENI RIVER AND RETU NOTE: TO ALL RO	JRN TO UNNAMED STRE	9, LEFT TO BROXWN ST ET, TO YELLOW STREE	T RIGHTTO GREEN	STREET, RIG	ET RIGHT TO UNNAMED RO HT TO P459 INTO MANDENI PICKING AND SETTING DO	TAXI RANK.
2.5	FROM MANDENI RANK. NOTE: TO ALL RO		9, LEFT TO MASOMONC			RE RIGHT TO P459 AND RIG PICKING AND SETTING DO	
2.6	196RCN8500T564 FROM MANDENI RIGHT TO MALAN	I - MANDINI TO WHITE C TAXI RANK LEFTTO P459 NDELA ROAD INTO P459 DADS THAT HAVE BEEN	9 LEFTTO LNKONJANE R AND TURN RIGHT TO M	ANDENI TAXI RAN	K.	), LEFT TO NEMBE ROAD, R PICKING AND SETTING DOV	
2.7	FROM MANDENI ROAD LEFT TO F LEFT TO ROAD 9	COAD R116, LEFT TO, GC 2, RIGHT TO EKUTHULE DADS THAT HAVEBEEN I	9, LEFT TO NKONJANE F CUMASHE ROAD, RIGHT NI ROAD. LEFT TO MASA	TO INTSHE ROAD, AKHANE ROAD, LN	RIGHT TO MAI TO P459 AND F	D, LEFT TO NEMBE ROAD, I BHENGWANE ROAD, LEFT RIGHT TO MANDENI TAXI RA PICKING AND SETTING DOV	TO MASAKHANE ROAD, ANK
2.8	FROM MANDENI SALVESH ROAD, ROAD 61, LEFT T NOTE: TO ALL RO	IEFT TO UMVEMVE, RIG O PHUMULA ROAD AND	39 LEFT TO NKONJANE S 3HT TO IMBILA ROAD , LE RETURN ON THE SAME	EFT TO SIYAKHUL	A ROAD RIGHT ENI TAXI RANK	REET, LEFT TO BAMBANAN TO ROAD 67, RIGHT TO ND (. PICKING AND SETTING DO)	UMO ROÁD, LEFT TO
2.9		0047523 - MANDINI TO S	TANGER				
	BLYTHEDALE BE		RIGHT INTO LINK STRE			THEN AT AN INTERSECTION BALCOMB STREET THEN LE	
2.10	FROM MANDINI 1	AXI RANK USE THE OUT	RANK TO MELMOTH TAX IWARD ROUTES AS STA REET AND THEN TURN L	TED IN ROUTE 2 A		LONG R66/ R34 MELMOTH E	
			T INTO VICTORIA STREE JSING THE SAME FORW		PIET RETIEF S	STREET BECOMING R66 PR	OCEED ALONG
2.11	FROM MANDINI 1		E ALONG ROAD NO.P459			ARDS R102 NORTHWARDS ( ROUTE 2 TOWARDS R102,	
	BECOMES GRAN	THAM HIGHWAY THEN 1 AY WHICH LEADS TO EM		FOURTH AVENUE	CIRCLE THEN	LEFT AND DRIVE ALONG TA	
	REVERSE ROUTI						

-	24			
		transport		GAZETTE
- Gh		Department:		LGKZNG39-2020-JAN
-	AUGULTURE SAURE	Transport Province of KwaZulu-Natal		REGION: ALL
40.40				
12.12	FROM MANDINI TURN LEFT INTO BLYTHEDALE BI LEFT INTO M4, ROAD. PROCEE SMITH STREET	O ROAD NO.258 THEN PROCEED ONTO A EACH DRIVE ALONG R74 AND THEN JOIN THEN PROCEED TOWARDS THE CITY CE D ALONG AND TURN RIGHT INTO LEOPC	ARD ROAD FROM THE RANK THEN TURN RIGH N ON RAMP TO R102, TURN LEFT SOUTHWARI I INTO N2 FREEWAY. PROCEED ALONG N2 FRE	DS ALONG R102.AT STANGER TURN LEFT INTO EEWAY AND TURN LEFT AT UMHLANGA INTO M41 V ARGYLE ROAD THEN LEFT INTO R102 UMGENI HEN JOIN WILLIAMS ROAD. TURN RIGHT INTO
	CLOETE JUNCT PROCEED ALON	TAXI RANK PROCEED AS STATED ABOV	THEN JOIN OLD DUTCH ROAD BECOMING AL REA STATION THEN PROCEED ALONG WILLIAM	HT INTO N2 FREEWAY DRIVE ALONG AND AT E.B. ICE STREET THEN RIGHT INTO MARKET ROAD IS ROAD AND TURN RIGHT INTO SMIT STREET
	PROCEED STRA	R'S CENTRE TAXI RANK EITHER RIGHT IN	CKWARDS USING THE SAME FORWARD ROUTI	D STREET AND JOIN CANONGATE ROAD THEN E AS STATED ABOVE OR DRIVE ALONG UMGENI
12.13	FROM MANDINI ALONG N2 FREE	E WAY. DRIVE ALONG N2 AND AFTER PAS FT INTO RIVERVIEW ROAD AND THEN RIC	IATUBA TAXI RANK 5 MENTIONED IN ROUTE 2 ABOVE THEN ALONG SSING KWAMSANE TOWNSHIP TURN RIGHT IN SHT INTO INYATHI ROAD RIGHT AGAIN INTO IN	TO ROAD NO.P237/ R618 PROCEED ALONG
	RETURN ROUTE FROM MTUBATU THE SAME FOR	UBA TAXI RANK DRIVE ALONG INKOSI MI	UBATUBA ROAD THE TURN LEFT INTO INYATH	II ROAD AND THEN DRIVE BACKWARDS USING
12.14	2206WA2206W9	00047517 - MANDINI TAXI RANK TO NONC	GOMA	
	BECOMING KING		S AS STATED IN ROUTE 2 ABOVE THEN ALON CHANGES BACK TO R66 AFTER PASSING ULU RN LEFT INTO NONGOMA TAXI RANK.	
	REVERSE ROUT	TE.		
			EN PROCEED STRAIGHT TO THE STARTING PO	INT USING THE SAME FORWARD ROUTE.
12.15		10047514 - MANDINI TO ESHOWE		
	ALSO CHANGES	S INTO ROAD NO.P265, PROCEED ALONG	459 BECOMING WHITE STREET AT ISITHEBE V AND TURN LEFT AND JOIN R102.TURN LEFT A BECOMING JOHN ROSS HIGHWAY THEN RIGH SHOWE TAXI RANK.	ND
		TAXI RANK TURN RIGHT INTO ROAD NO.	459 TURN LEFT INTO ROAD NO. 258 PROCEED NG AS STATED ABOVE TO THE FINAL DESTINA	
	AND PROCEED	ROAD NO.258 AND TURN LEFT INTO N2 FI ALONG R66 THEN LEFT TURN INTO KANO	REE WAY THEN LEFT INTO R66 ESHOWE DIRE( SELA ROAD AND LEFT TURN IN TO MANGOSU N RIGHT INTO A ROAD WHICH LEADS TO ESH(	ΓHU
	BACKWARDS U	E TAXI RANK TURN LEFT INTO MAIN ROAL SING THE SAME FORWARD ROUTE OR F	) THEN RIGHT INTO JOHN ROSS HIGHWAY BE ROM JOHN ROSS HIGHWAY PROCEED INTO O GELA ROAD THEN RIGHT INTO R66 AND DRIVE	SBORNE ROAD, THEN RIGHT INTO
12.16	FROM MANDINI	10047527 - MANDINI TAXI RANK TO MKUZI TAXI RANK MAKE USE OF OUTWARDS R JTE 14 ABOVE AND ARRIVE AT MKUZE TA	OUTES AS DETAILED IN ROUTES 8 & 9 ABOVE,	THEN ALONG R102 PROCEED ALONG AS
12.17	FROM MANDINI		I TAXI RANK S AS STATED IN ROUTE 2 ABOVE THEN ALONG NTO PRINCESS MAGOGO STREET THEN LEFT	
			MAGOGO STREET THEN LEFT INTO KING DINI	ZULU HIGHWAY BECOMING R66 THEN DRIVE
12.18	KZNNRCBC601N	NS110596 - MANDENI TO REDHILL		
			ONJANE ROAD, RIGHT TO MAFUNDA ROAD, LE T TO NEMBE ROAD, INTO P459, RIGHT TO MAN	
12.19	REKENS/ ISITHE ISITHEBE TURN BROWN STREE	EBE, SUNDUMBILI TO ISITHEBE INDUSTR I LEFT INTO BLUE STREET THEN GO ALO T, ORANGE STREET AND RED STREET.R	NG GREEN STREET THEN DRIVE ALONG ALL T	IETWORK ROUTE 10 UNIVERSITY PARK TO ONG AS DETAILED IN ROUTE 2 ABOVE THEN AT 'HE MAIN STREETS SUCH AS YELLOW STREET, P POINTS IN ISITHEBE INDUSTRIAL AREA DRIVE

		ransport epartment: ransport rovince of KwaZulu-Natal		GAZETTE LGKZNG39-2020-JAN REGION: ALL
1)	Application Number	r: APP0120772	2)	Gazette Number: LGKZNG39-2020-JAN
3)	Applicant: AJ MAZIE ID NO. 53032307230 Association: SIZWE		4)	Applicant Address: P.O BOX 1191 NEWCASTLE 2940
5)	Existing Licence Ho ID NO. NOT APPLIC	DIDER: NOT APPLICABLE ABLE	6)	Existing Licence Holder Address: NOT APPLICABLE
7)	Type of application	INCREASE IN CARRYING CAPACITY AND COV	8)	Operating Licence Number: LGKZN0103001169
9)	Vehicle Type: MINIE	BUS	10)	1 X 22 (SEATED) + 0 (STANDING)
11)	Region: AMAJUBA			
12.1	FROM NEWCASTLE UNTIL PIENAAR STR PASS GREYLINGSTF RIGHT TO DEVILLIEF RETURN JOUNEY	EET, TURN LEFT TO ALLEN STREET, TURN LEFT TO N1 RAD, BALFOUR, TURN RIGHT INTO N3, TURN INTO M2, C RS, TURN LEFT INTO WANDERERS, INTO PARK CITY RA	I1 TO R2: OFF TO H ANK.	STREET, TURN LEFT TO ALLEN STREET, TURN LEFT TO N11 TO R23 3 UNTIL PIENAAR STREET IN VOLKRUST TURN LEFT INTO R23, JARROW, INTO ANDERSON, TURN RIGHT TO RISSIK STREET, TURN

RETURN JOUNEY DEPART FROM ARK CITY RANK, DEVILLIERS STREET, TURN LEFT HARRISON STREET, TURN RIGHT INTO COMMISSIONER STREET, TURN LEFT INTO SIMMOND STREET, INTO M2 EAST INTO N3 AND THEN CONTINUE WITH SAME ROUTE.

		<b>transport</b> Department: Transport Province of KwaZulu-Natal		GAZETTE LGKZNG39-2020-JAN REGION: ALL
	artills 200			
3)	Applicant: BHEk ID NO. 87112957		2) 4)	Gazette Number: LGKZNG39-2020-JAN Applicant Address: 145 HILLDALE DRIVE NEWLANDS WEST 4037
	Existing Licence ID NO. NOT APP	Holder: NOT APPLICABLE LICABLE	6)	Existing Licence Holder Address: NOT APPLICABLE
7)	Type of applicat	ion: NEW OPERATING LICENCE	8)	Operating Licence Number: NOTAVAILABLE
9)	Vehicle Type: M	INIBUS	10)	1 X 15 (SEATED) + 0 (STANDING)
11)	Region: ILEMBE			
12.1	FROM MANDENI LEFT TO P459 AI NOTE: TO ALL R	ND THEN TURN RIGHT AND IMMEDIATE LEFT TO MAN	IDENI TAXI RANI	L REACHING KHENANA, AND RETURN ON THE UNNAMED ROAD, K. N, THERE IS PICKING AND SETTING DOWN OF PASSENGERS
12.2	FROM MANDENI CLINIC .PASS NY NOTE: TO ALL R	ONI UNTIL REACHING VUTHA AND RETURN BACK WI	ITH P459 TO MA	ON AN UNNAMED ROAD, TURN RIGHT TO P459 PASS ISITHEBE NDENI TAXI RANK. N, THERE IS PICKING AND SETTING DOWN OF PASSENGERS
12.3	FROM MANDENI	) LEFT TO P458 LEFT TO P569 AND RETURN TO MANE OADS THATHAVE BEEN MENTIONED ABOVE ARE LOC	DENI TAXI RANK	NAMED ROAD AND REACH INDIAN VILLAGE, RETURN TO ON THE SAME ROUTE. I, THERE IS PICKING AND SETTING DOWN OF PASSENGERS UNTIL
12.4	FROM MANDENI RIVER AND RET NOTE: TO ALL R	URN TO UNNAMED STREET, TO YELLOW STREET RIG	SHTTO GREEN S	LLOW STREET RIGHT TO UNNAMED ROAD PASS UMSUNDUZI STREET, RIGHT TO P459 INTO MANDENI TAXI RANK. N, THERE IS PICKING AND SETTING DOWN OF PASSENGERS
12.5	FROM MANDENI RANK. NOTE: TO ALL R			ULELE STORE RIGHT TO P459 AND RIGHT TO MANDENI TAXI N, THERE IS PICKING AND SETTING DOWN OF PASSENGERS
12.6	FROM MANDENI RIGHT TO MALA	NDELA ROAD INTO P459 AND TURN RIGHT TO MANDE OADS THAT HAVE BEEN MENTIONED ABOVE ARE IOC	ENI TAXI RANK.	UNDA ROAD, LEFT TO NEMBE ROAD, RIGHT TO PHUMULA ROAD, I, THERE IS PICKING AND SETTING DOWN OF PASSENGERS UNTIL
12.7	FROM MANDENI ROAD LEFT TO F LEFT TO ROAD S NOTE: TO ALL R	ROAD R116, LEFT TO, GCUMASHE ROAD, RIGHT TO IN 02, RIGHT TO EKUTHULENI ROAD. LEFT TO MASAKHA	NTSHE ROAD, R	FUNDA ROAD, LEFT TO NEMBE ROAD, LEFT TO MASAKHANE IGHT TO MABHENGWANE ROAD, LEFT TO MASAKHANE ROAD, ) P459 AND RIGHT TO MANDENI TAXI RANK I, THERE IS PICKING AND SETTING DOWN OF PASSENGERS UNTIL
12.8	FROM MANDENI SALVESH ROAD ROAD 61, LEFT 1 NOTE: TO ALL R	, IEFT TO UMVEMVE, RIGHT TO IMBILA ROAD , LEFT T TO PHUMULA ROAD AND RETURN ON THE SAME ROU	TO SIYAKHULA F	AFUNDA STREET, LEFT TO BAMBANANI STREET, RIGHT TO COAD RIGHT TO ROAD 67, RIGHT TO NDUMO ROAD, LEFT TO II TAXI RANK. N, THERE IS PICKING AND SETTING DOWN OF PASSENGERS
12.9	2206WA1205GJ1	0047523 - MANDINI TO STANGER		
	BLYTHEDALE BE RANK. RETURN	ACH IN STANGER TURN RIGHT INTO LINK STREET A USING THE SAME ROUTE	ND RIGHT AGAI	E 1 ABOVE THEN AT AN INTERSECTION OF R102 AND N JOINING BALCOMB STREET THEN LEFT INTO STANGER TAXI
12.10	FROM MANDINI	0047487 - MANDINI TAXI RANK TO MELMOTH TAXI RA TAXI RANK USE THE OUTWARD ROUTES AS STATED IGHT INTO VICTORIA STREET AND THEN TURN LEFT	IN ROUTE 2 ABO	OVE THEN ALONG R66/ R34 MELMOTH BECOMING PIET RETIEF I TAXI RANK.
		H TAXI RANK TURN RIGHT INTO VICTORIA STREET AN THE STARTING POINT USING THE SAME FORWARD		ET RETIEF STREET BECOMING R66 PROCEED ALONG
12.11		0047518 - MANDINI TO EMPANGENI		
	NO.P459 BECOM BECOMES GRAM	IING WHITE STREET AT ISITHEBE AND PROCEED ALC	ONG AS DETAILE	IO.258 TOWARDS R102 NORTHWARDS OR DRIVE ALONG ROAD ED ABOVE IN ROUTE 2 TOWARDS R102,AT EMPANGENI R102 RCLE THEN LEFT AND DRIVE ALONG TANNER ROAD THEN RIGHT NTO A LONG DISTANCE TAXI RANK.
	REVERSE ROUT	Ε.		
		ENI TAXI RANK JOIN TANNER ROAD THEN TURN LEFT VARD ROUTE TO DRIVE BACK TO THE STARTING POI		O FOURTH AVENUE CIRCLE AND PROCEED ALONG R102, USE

No. 2163 225

1	× 100 100 100 100 100 100 100 100 100 10			_
		transport		GAZETTE
- Ch		Department:		LGKZNG39-2020-JAN
- 4	ACTIVITY SALE	Transport Province of KwaZulu-Natal		REGION: ALL
	ANNE STOR			
12.12	FROM MANDINI TURN LEFT INTO BLYTHEDALE BE LEFT INTO M4, ROAD. PROCEEL SMITH STREET	) ROAD NO.258 THEN PROCEED ONTO A SACH DRIVE ALONG R74 AND THEN JOIN THEN PROCEED TOWARDS THE CITY CE D ALONG AND TURN RIGHT INTO LEOPO	RD ROAD FROM THE RANK THEN TURN RIGHT N ON RAMP TO R102, TURN LEFT SOUTHWARD INTO N2 FREEWAY. PROCEED ALONG N2 FREE	S ALONG R102.AT STANGER TURN LEFT INTO EWAY AND TURN LEFT AT UMHLANGA INTO M41 ARGYLE ROAD THEN LEFT INTO R102 UMGENI EN JOIN WILLIAMS ROAD. TURN RIGHT INTO
	CLOETE JUNCTI PROCEED ALON	TAXI RANK PROCEED AS STATED ABOVE ON TURN LEFT INTO N3 TOWARDS EAST	THEN JOIN OLD DUTCH ROAD BECOMING ALIO EA STATION THEN PROCEED ALONG WILLIAMS	
	PROCEED STRA	'S CENTRE TAXI RANK EITHER RIGHT IN		STREET AND JOIN CANONGATE ROAD THEN AS STATED ABOVE OR DRIVE ALONG UMGENI
12.13	FROM MANDINI	WAY. DRIVE ALONG N2 AND AFTER PAS T INTO RIVERVIEW ROAD AND THEN RIG	ATUBA TAXI RANK MENTIONED IN ROUTE 2 ABOVE THEN ALONG ISING KWAMSANE TOWNSHIP TURN RIGHT INT INTO INYATHI ROAD RIGHT AGAIN INTO INK	O ROAD NO.P237/ R618 PROCEED ALONG
	RETURN ROUTE FROM MTUBATU THE SAME FORM	IBA TAXI RANK DRIVE ALONG INKOSI MT	UBATUBA ROAD THE TURN LEFT INTO INYATHI	ROAD AND THEN DRIVE BACKWARDS USING
12.14	2206WA2206W90	00047517 - MANDINI TAXI RANK TO NONG	OMA	
	BECOMING KING		S AS STATED IN ROUTE 2 ABOVE THEN ALONG CHANGES BACK TO R66 AFTER PASSING ULUN RN LEFT INTO NONGOMA TAXI RANK.	
	REVERSE ROUT	Ε.		
	FROM NONGOM	A TAXI RANK TURN RIGHT INTO R66 THE	N PROCEED STRAIGHT TO THE STARTING POIL	NT USING THE SAME FORWARD ROUTE.
12.15	2206WA22071T1	0047514 - MANDINI TO ESHOWE		
	ALSO CHANGES PROCEED ALON	INTO ROAD NO.P265, PROCEED ALONG	459 BECOMING WHITE STREET AT ISITHEBE WI AND TURN LEFT AND JOIN R102.TURN LEFT AN BECOMING JOHN ROSS HIGHWAY THEN RIGHT SHOWE TAXI RANK.	ND
		TAXI RANK TURN RIGHT INTO ROAD NO.	459 TURN LEFT INTO ROAD NO. 258 PROCEED NG AS STATED ABOVE TO THE FINAL DESTINAT	TION.
	AND PROCEED	OAD NO.258 AND TURN LEFT INTO N2 FF ALONG R66 THEN LEFT TURN INTO KANO	REE WAY THEN LEFT INTO R66 ESHOWE DIREC SELA ROAD AND LEFT TURN IN TO MANGOSUTH N RIGHT INTO A ROAD WHICH LEADS TO ESHO	HU
	BACKWARDS US	TAXI RANK TURN LEFT INTO MAIN ROAD	THEN RIGHT INTO JOHN ROSS HIGHWAY BEC ROM JOHN ROSS HIGHWAY PROCEED INTO OS SELA ROAD THEN RIGHT INTO R66 AND DRIVE I	BORNE ROAD, THEN RIGHT INTO
12.16	FROM MANDINI	0047527 - MANDINI TAXI RANK TO MKUZE TAXI RANK MAKE USE OF OUTWARDS R TE 14 ABOVE AND ARRIVE AT MKUZE TA	OUTES AS DETAILED IN ROUTES 8 & 9 ABOVE, 7	THEN ALONG R102 PROCEED ALONG AS
12.17	FROM MANDINI		I TAXI RANK AS STATED IN ROUTE 2 ABOVE THEN ALONG F NTO PRINCESS MAGOGO STREET THEN LEFT I	
	BACKWARDS AL	AXI RANK TURN RIGHT INTO PRINCESS ONG THE SAME FORWARD ROUTE.	MAGOGO STREET THEN LEFT INTO KING DINIZI	ULU HIGHWAY BECOMING R66 THEN DRIVE
12.18	KZNNRCBC601N	S110596 - MANDENI TO REDHILL		
			ONJANE ROAD, RIGHT TO MAFUNDA ROAD, LEI TO NEMBE ROAD, INTO P459, RIGHT TO MANE	

		<b>transport</b> Department: Transport Province of KwaZulu-Natal		GAZETTE LGKZNG39-2020-JAN REGION: ALL
1)	Application Num	nber: APP0120786	2)	Gazette Number: LGKZNG39-2020-JAN
3)	Applicant:  SO ID NO. 2017/6529 Association: NC		4)	Applicant Address: P.O. BOX 1349 DURBAN 4000
5)	Existing Licence ID NO. NOT APP	• Holder: NOT APPLICABLE LICABLE	6)	Existing Licence Holder Address: NOT APPLICABLE
7)	Type of applicat	ion: NEW OPERATING LICENCE	8)	Operating Licence Number: NOTAVAILABLE
9)	Vehicle Type: O	THER	10)	1 X 0 (SEATED)
11)	Region: DURBA	N CENTRAL		
12.1	KZPRERC281398	34 - FROM J1263 KWAMASHU TO PRE-ARRANGED PICK I	JP POINTS \	WITHIN KWAZULU NATAL.

No. 2163 227

K		transport		GAZETTE
2		Department:		
2		Transport		REGION: ALL
	AND SALKE SALKE	Province of KwaZulu-Natal		REGION. ALL
1)		nber: APP0120787	2)	Gazette Number: LGKZNG39-2020-JAN
3)	Applicant: IK CE ID NO. 62072804	124081	4)	Applicant Address: P.O BOX 59066
	Association: BA	MBANANI TAXI ASSOCIATION(KZN)		MUNSTER 4278
5)	Existing Licence ID NO. NOT APP	e Holder: NOT APPLICABLE PLICABLE	6)	Existing Licence Holder Address: NOT APPLICABLE
7) Type of application: NEW OPERATING LICENCE 8) Operatin			Operating Licence Number: NOTAVAILABLE	
9)	Vehicle Type: M	INIBUS	10)	1 X 15 (SEATED) + 0 (STANDING)
11)	Region: UGU-OGWINI			
12.1	12006E02206E20055165 - 4 PORT EDWARD / XOLO / GCILIMA ROUTE PORT EDWARD TAXI RANK TOWARDS XOLO ROUTE TRIBAL AREA, PORT EDWARD / IZINGOLWENI TAR ROAD, TURN RIGHT PENDUKA TOWARDS GCILIMA AND TOWARDS MARGATE TAXI RANK PROCEED WITH GRAVEL ROAD -PENDUKA MANZAMHLOPHE GRAVEL ROAD PROCEED PASS JABULANI STORE D1095 GRAVEL XOLO SERVICE GRAVEL ROAD PROCEED ALONG TOWARDS GDILIMA, KWAMKHIZA STORE - DROP OFF AND PICK UP TURN LEFT TO D1092 NKONENI, TURN AROUND AT NKONENI / TUTUKA TAXI RANK, TURN RIGHT - OKHUSHWINI GRAVEL ROAD - THOKOTHE ROAD - SERVICE ROAD, DELIHLAZO TAXI RANK, TURN AROUND SAME ROUTE BACK.			
12.2	2206EO2206EZ0	0194263 - GCILIMA TO MARGATE GCILIMA TAXI R	ANK.	
	FROM GCILIMA R-D MARGATE, SERVICE TURN LEFT NKAMPINI-MBAMBI HIGH SCHOOL PICK UP DROP OFF MQADI STOPPING ZONE, TURN RIGHT D203- BHOKODISA, STOP AT MHLABULUNGILE SCHOOL, THANDOKUHLE STORE/SHAKA STORE DROP OFF AND PICK UP, PROCEED ALONG D203, TURN LEFT R61 TOWARDS MARGATE, TURN LEFT AT RAMSGATE TURN OFF, TURN RIGHT AT ALFORD AVENUE, TURN LEFT IN MARINE DRIVE, TURN INTO EMOYENI TAXI RANK, RETURN SAME BACK TO GCILIMA.			
12.3	2206EO2206EZ0	0194265 - 8.GCILIMA ROUTE TO MARGATE.		
	FROM GCILIMA TAXI RANK, GCILIMA ROAD, MARGATE SERVICE TURN LEFT NKAMPINI MBAMBI HIGH SCHOOL PICK UP AND DROP OFF, MQADI STOPPING ZONE TURN RIGHT D203 BHOKODISA, STOP AT MHLABULUNGILE SCHOOL, THANDOKUHLE / SHAKA STORE DROP OFF AND PICK UP, PROCEED ALONG D203, TURN LEFT AT R61 TOWARDS MARGATE, TURN LEFT AT RAMSGATE TURN OFF, TURN LEFT IN MARINE DRIVE, TURN RIGHT INTO EMOYENI TAXI RANK, AND RETURN OPPOSITE ROUTE BACK.			
12.4	2206EV2206EZ0	0055166 - GCILIMA TO MARGATE		
	GCILIMA TAXI RANK, GCILIMA ROAD, MARGATE, SERVICE - TURN LEFT NKAMPINI - MBAMBI HIGH SCHOOL PICK UP AND DROP OFF, MQADI STOPPING ZONE, TURN RIGHT D203 - BHODISA, STOP AT MHLABULUNGILE SCHOOL, THANDOKUHLE / SHAKA STORE DROP OFF AND PICK UP PROCEED ALONG D203, TURN LEFT R61 TOWARDS MARGATE, TURN LEFT AT RAMSGATE TURN OFF, TURN RIGHT AT ALFORD AVENUE, TURN LEFT IN MARINE DRIVE, TURN RIGHT INTO EMOYENI TAXI RANK, RETURN OPPOSITE ROUTE BACK.			
12.5	2206EV2206EZ0	0194264 - MVUTSHINI TO MARGATE.		
	D1091 AT BANG RIGHT INTO FAS	UNI STORE PICK UP BANGUNI STORE, PROCEED	THEN TURN LEFT	WANKUNTSHANE PICK UP AT MBHELE BUS STOP, TURN RIGHT TO T INTO GRAVEL ROAD OATLANDS TOWARDS GAMALAKHE, TURN TE TURN LEFT WITH R620 TO MARGATE-PROCEED WITH MARINE I.
12.6	FROM MARGATE SOUTHBROOM, AT GCILIMA PHA	TURN RIGHT INTO BUSHY VALE NO.1 PROCEED ( ATHWA HIGH SCHOOL, TURN ON THE R102MARIN KE RAMSGATE TURN OFF ON TOLL ROAD, TURN (	ON GRAVEL ROAD	R61 TOWARDS RAMSGATE, USE OLD RAMSGATE ROAD - ROAD AT D COME OUT AT BUSHY VALE NO.3 D337 - MARINA BEACH, PICK UP ND DROP OFF ZONE AT SOUTHBROOM, TURN LEFT ON THE R102 TO D AVENUE, TURN LEFT IN R61 MARINE DRIVE TURN RIGHT INTO
12.7	2206EZ22067A00	0055168 - MVUSHINI TO MARGATE		
	GRAVEL ROAD - INTO GRAVEL R STOP AT MBHEL	OATSLANDS - TOWARDS GAMALAKHE, TURN RIG OAD, PICK UP AND DROP OFF AT THE STAR POIN	GHT INTO D1097,1 NTS RANK, MVUTS	ARINE DRIVE ,TURN RIGHT INTO FASCADALE ROAD TURN RIGHT INTO TURN LEFT INTO D1091 AT BUNGANI STORE PROCEED STRAIGHT SHINI STOP - OFF AND PICK UP, WILTON ROAD - PROCEED LEFT SHANE ROAD GRAVEL ,TURN AROUND AT MANKUTSHANE RANK
12.8	2206FG21008S1	0055171 - PORT EDWARD TO PORT SHEPSTONE		
	FROM TAXI RANK TURN RIGHT IN MARINE DRIVE - R61, PROCEED WITH MARINE DRIVE TOWARDS SHELLEY BEACH, MANABA PICK UP ON MARINE DRIVE - GOLDEN MOON, DROP OFF IN MARINE DRIVE - UVONGO BUS STOP UVONGO - MARINE DRIVE PICK UP AND DROP OFF AT ST. MICHAEL-ON- SEA PROCEED MARINE DRIVE R61 TOWARDS SHELLY BEACH, STOP AT ABRIE SPIES MARINE DRIVE AT PICK UP AND DROP OFF AT DRIVE WITH MARINE DRIVE, STOP AND PICK UP IN MARINE DRIVE (OLD DRIVE-IN), PROCEED WITH MARINE DRIVE-PICK UP AND DROP OFF AT DD MCDONALDS FARM, STOP AND DROP OFF AT PORT SHEPSTONE TECHNIKON PROCEED WITH THE R61 - TURN RIGHT AT QUARRY ROAD INTERSECTION, TURN LEFT IN BAZELY ROAD, TURN LEFT IN CONNER STREET, TURN RIGHT IN MCARTHUR STREET, TURN RIGHT IN DENNIS SHEPSTONE, TURN LEFT IN RYDER STREET ACROSS NELSON MANDELA DRIVE INTO PORT SHEPSTONE TAXI RANK SAME ROUTE BACK.			
12.9	2206FG22067A0	0194261 - PORT EDWARD TO PORT SHEPSTONE		
	PICK UP AND DF DROP OFF MAR ALFORD ROAD / STOP, PROCEEI AT ST MICHAEL: DONALDS FARM LEFT IN BAZLEY RYDER STREET	ROP OFF AT MUNSTER, PROCEED TO TRAFALGAI INA BEACH PROCEED TOWARDS SOUTHBROOM AND TURN RIGHT WITH ALFORD TO R620, PROCE D WITH MARINE DRIVE UVONGO PICK UP AND DF S, PROCEED TO SHELLY BEACH STOP AT ABRI SI I STOP AND DROP OFF PORT SHEPSTONE TECHI ROAD TURN LEFT INTO CORNNER ROAD TURN I	R PICK UP AND DI BUS STOP PICK L EED WITH R620 MA ROP OFF UVONG PIES PICK UP ANE NIKON PROCEED RIGHT IN MC ARTI	JRN LEFT TO R61 AND PROCEED WITH R61 TOWARDS MUNSTER ROP OFF AND PROCEED TOWARDS SAN LAMEER PICK UP AND UP AND DROP. PROCEED STRAIGHT WITH R61, TURN LEFT TO JARINE DRIVE TO MANABA PICK UP AND DROP OFF AT MANABA BUS GO BUS STOP, PROCEED TO ST MICHAELS PICK UP AND DROP OFF D DROP OFF, PROCEED WITH MARINE DRIVE TOWARDS MC WITH R61TURN RIGHT AT QUARRY ROAD INTERSECTION TURN THUR STREET TURN RIGHT IN DENNIS SHEPSTONE TURN LEFT IN SAME ROUTE BACK TO PORT EDWARD.(CHANGE OF STARTING

		transport	GAZETTE
Q		Department:	LGKZNG39-2020-JAN
		Transport	
	SAME SAME	Province of KwaZulu-Natal	REGION: ALL
12.10		0055162 - MARGATE TO PORT EDWARD	
	ROAD, PROCEEL EDWARD, PICK L THE R620 TOWA	WITH TOLL THROUGH SOUTHBHROOM	VE,PICK UP AT VILLA DEL SOL,TURN RIGHT ALFORD AVENUE 61 - TURN LEFT R61 TOLL ,PICK UP AND DROP OFF SOUTHBROOM,PROCEED ALONG R620 TOWARDS PORT ZEED ON THE R620 TOWARDS TRAFALGAR,PICK AND DROP OFF AT TRAFALGAR PROCEED ON AT MUNSTER,PROCEED ON THE R620 PICK UP AND DROP OFF AT IZINGOLWENI TURN ROUTE BACK TO MARGATE.
12.11	2206FG2206FK0	0055163 - 2. PORT EDWARD /IZINGOLWE	NI/BRAEMER/MARGATE ROUTE.
	IZINGOLWENI, T ROAD- ENKOME PROCEED TO BA	URN RIGHT - GRAVEL ROAD BRAEMAR/ NI TOWARDS NZIMANDE, PROCEED ALC	TURN LEFT INTO BRAEMAR ROAD, PROCEED ALONG BRAEMAR ROAD TOWARDS NZIMANDE ROAD, ENKONENI STORE-DROP OFF AND PICK UP, PROCEED ALONG GRAVEL ING PASS ENTABENI SCHOOL, PROCEED SOMBISI STORE, TURN LEFT D861 TO WOZA WARDS PORT EDWARD PROCEED PAST TONGASI SCHOOL, TONGASI TAXI RANK,BALUNA K SAME ROUTE BACK.
12.12	2206FG2206FQ0	0055164 - PORT EDWARD TO WOZA	
	BEACH, TURN LE	EFT TOWARDS IZINGOLWENI, NZIMAKWE O IZINGOLWENI GRAVEL ROAD PASS JE	N ROAD ROBOTS PROCEED R61 TOLL TOWARDS MARGATE, PROCEED R61 PAST PALM E ROAD - TAR ROAD PROCEED TO THE OLD MUNSTER ROAD – MUNSTER SHOPPING CENTRE, ERICO STORE, PICK UP AND DROP OFF AT GATE STORE, TONGASI ROAD D1097,TURN RIGHT A ROAD, TURN LEFT TO PORT EDWARD TAXI RANK.
12.13	2206FG2206LS10	0055170 - 8. LAMONT ROUTE - MARGATE	
	PICK AND DROP STOP - STOP OF	OFF, MTHOMBOTHI SCHOOL STOPPING F AND PICK UP - DIP TANK, TURN OFF T	D D1091, STOP MONDE HIGH SCHOOL PROCEED ALONG D1091 GRAVEL ROAD, DLAMINI STOP ZONE PROCEED ALONG TO LUDIMOLA CLINIC – PICK AND DROP OFF ZONE, LAMONG BIG O SERVICE ROAD NQMWEMABALA, TURN RIGHT TOWARDS SUNDUZA ROAD PROCEED UND AT SUNDUZA TAXI RANK USE THE SAME ROUTE BACK TO MARGATE TAXI RANK AND
12.14	2206FG220BGG0	00194259 - PORT EDWARD TO WOZA / NZ	IMAKWE ROUTE.
	FROM PORT EDWARD TAXI RANK TURN RIGHT INTO MAIN ROAD ROBOT, PROCEED R61 TOLL TOWARDS MARGATE, PROCEED R61 PALM BEACH, TURN LEFT TOWARDS IZINGOLWENI. NZIMAKWE ROADTARR ROAD, PROCEED TO MUNSTER ROAD ?MUNSTER SHOPPING CENTRE, TURN RIGHT INTO IZINGOLWENI GRAVEL ROAD PASS JERICHO STORE PICK UP AND DROP OFF AT GATE STORE, THONGASI ROAD D1097, TURN RIGHT D0861- WOZA ROAD, PROCEED STRAIGHT ALONG WOZA ROADD, TURN LEFT TO PORT EDWARD TAXI RANK.		
12.15	2206FG220BGG0	00194260 - PORT EDWARD - XOLO/ GCILII	MA ROUTE
	ROAD, TURN RIC ROAD, PROCEEI DROP OFF AND	GHT PENDUKA TOWARDS GCILIMA AND I D PASS JABULANI STORE D1095 GRAVEI PICK UP, TURN LEFT TO D1092 NKOTHA	WARD TAXI RANK TOWARDS XOLO ROUTE TRIBAL AREA, PORT EDWARD/ IZINGOLWENI TARR WARGATE TAXI RANK, PROCEED WITH GRAVEL ROAD PENDUKA MANZAMHLOPHE GRAVEL - XOLO SERVICE GRAVEL ROAD, PROCEED ALONG TOWARDS GCILIMA, KWA MKHIZE STORE ? NENI, TURN AROUND AT NKOTHANENI/THUTHUKA TAXI RANK, TURN RIGHT OKHUSHWINI TAXI RANK, TURN AROUND SAME BACK.
12.16	220BGG2206EZ0	0194262 - PORT EDWARD TO MARGATE.	
	PICK UP AND DF DROP OFF MAR	ROP OFF AT MUNSTER, PROCEED TO TR NA BEACH PROCEED TOWARDS SOUTH	ROBOT, AT THE ROBOT TURN LEFT TO R61 AND PROCEED WITH R61 TOWARDS MUNSTER AFALGAR PICK UP AND DROP OFF AND PROCEED TOWARDS SAN LAMEER PICK UP AND 1BROOM BUS STOP PICK UP AND DROP OFF, PROCEED STRAIGHT WITH R61, TURN LEFT TO ), PROCEED WITH R620 TO EMOYENI TAXI RANK, SAME ROUTE BACK TO THE RANK.
12.17	220BGG2206FG0	00194258 - PORT EDWARD / BRAEMAR/IZ	INGOLWENI/ MARGATE ROUTE
	IZINGOLWENI, T ROAD – ENKONE PROCEED TO BE BALULA ROAD, T	URN RIGHT- GRAVEL ROAD BREAMER /N ENI TOWARDS NZIMAKWE, PROCEED AL 14MBULA TAXI RANK, THONGASI ROAD FURN RIGHT TOWARDS PORT EDWARD	RT EDWARD TURN LEFT INTO BREAMER ROAD. PROCEED ALONG BREAMER ROAD TOWARDS JZIMAKWE ROAD, ENKONENI STORE- DROP OFF AND PICK UP, PROCEED ALONG GRAVEL .ONG, PASS ENTABENI SCHOOL, PROCEED SOMPISI STORE, TURN LEFT D861 TO WOZA, TOWARDS PORT EDWARD, PROCEED PASS THONGASI SCHOOL, THONGASI TAXI RANK, TAXI RANK, SAME ROUTINE BACK.
12.18	220BGY2206EZ0	0194266LAMONT ROUTE- MARGATE .	
	STOP PICK UP A LAMONT BIG ST	ND DROP OFF, MTHOMBOTHI SCHOOL S	AD D1091, STOP MLONDE HIGH SCHOOL, PROCEED ALONG D1091 GRAVEL ROAD, DLAMINI STOPPING ZONE, PROCEED ALONG TO LUDIMALA CLINIC PICK UP AND DROP OFF ZONE, K, TURN OFF TO SERVICE ROAD NGWEMABALA, TURN TOWARDS SUNDUZA TAXI RANK. USE XETURN.

		<b>transport</b> Department: Transport Province of KwaZulu-Natal		GAZETTE LGKZNG39-2020-JAN REGION: ALL	
1)	Application Nun	nber: APP0120790	2)	Gazette Number: LGKZNG39-2020-JAN	
3)	Applicant: N MA ID NO. 86061068 Association: ED		4)	Applicant Address: P.O. BOX 44041 ELANDSKOP 3226	
5)	Existing Licence ID NO. 54121202	<b>e Holder:</b> ND MADLALA 215084	6)	Existing Licence Holder Address: P O BOX 44041 ELANDSKOP 3226	
7)	Type of applicat	tion: NORMAL TRANSFER	8)	Operating Licence Number: LGKZN0403001042	
9)	Vehicle Type: M	INIBUS	10)	1 X 11 (SEATED) + 0 (STANDING)	
11)	Region: UMGUN	IGUNDLOVU			
	ESIGODINI ROUTE FROM ESIGODINI TERMINUS THROUGH GEORGETOWN ROAD 6 TO MUNICIPAL ROAD 7 INTO EDENDALE ROAD RIGHT INTO LONGMARKET STREET LEFT INTO RETIEF STREET TO DESTINATION AT RETEIF STREET TERMINAL. FROM DESTINATION ALONG PIETERMARITZ STREET LEFT INTO WEST STREET RIGHT INTO LOOP STREET LEFT INTO EDENDALE ROAD TO MUNICIPAL ROAD 7 THROUGH GEORGETOWN ROAD 6 TO ESIGODENI TERMINUS.				
12.2	22069B2100H300049115 - EDENDALE TO PIETERMARITZBURG EDENDALE ROUTE FROM GEORGETOWN LIBRARY TERMINUS THROUGH GEORGETOWN ROAD 6 TO MUNICIPAL ROAD 7 TO EDENDALE ROAD. RIGHT INTO LONGMARKET STREET LEFT AT RETIEF STREET LEFT AT PIETERMARITZ STREET TO DESTINATION AT ASMALLS CAR PARK SITE OFF PIETERMARITZ STREET. FROM DESTINATION ALONG PIETERMARITZ STREET LEFT INTO WEST STREET. RIGHT INTO LOOP STREET LEFT INTO EDENDALE TO MUNICIPAL ROAD 7 THROUGH GEORGETOWN ROAD 6 TO ORIGIN AT GEORGETOWN LIBRARY TERMINUS.				
12.3	2206952100H300049117 - EDENDALE TO PIETERMARITZBURG ENHLAZATSHE ROUTE FROM TERMINUS AT ENHLAZATSHE THROUGH GEORGETOWN ROAD 5 TO MUNICIPAL ROAD 7 LEFT INTO EDENDALE ROAD RIGHT AT LONGMARKET STREET LEFT AT RETIEF STREET LEFT AT PIETERMARITZ STREET TO DESTINATION POINT AT ASMALLS CAR PARK OFF PIETERMARITZ STREET. FROM DESTINATION ALONG PIETERMARITZ STREET LEFT INTO WEST STREET RIGHT AT LOOP STREET LEFT AT EDENDALE ROAD TO MUNICIPAL ROAD 7 THROUGH GEORGETOWN ROAD 5 TO ENHLAZATSHE TERMINUS.				
12.4	2206952100H300049113 - SMERO TO PIETERMARITZBURG SMERO ROUTE FROM SMERO TERMINUS AT WATERWORKS THROUGH GEORGETOWN ROADS, 9, 8, 6 TURN RIGHT TO MUNICIPAL ROAD 7 TO EDENDALE ROAD RIGHT AT LONGMARKET STREET LEFT AT RETIEF STREET LEFT AT PIETERMARITZ STREET TO DESTINATION AT ASMAL'S CAR PARK OFF PIETERMARITZ STREET FROM DESTINATION ALONG PIETERMARITZ STREET LEFT INTO WEST STREET RIGHT AT LOOP STREET LEFT INTO EDENDALE ROAD TO MUNICIPAL ROAD 7 GEORGETOWN ROADS 6, 8, & 9 TO SMERO TERMINUS AT WATERWORKS.				

		transport		GAZETTE
2		Transport		LGKZNG39-2020-JAN
	ALASSANAUE SALVE	Province of KwaZulu-Natal		REGION: ALL
1)	Application Nur	nber: APP0120791	2)	Gazette Number: LGKZNG39-2020-JAN
3)	Applicant: SP D ID NO. 81030355 Association: PII		4)	Applicant Address: A1288 NEWTOWN AREA INANDA
5)	Existing Licence ID NO. NOT APP	e Holder: NOT APPLICABLE PLICABLE	6)	4309 Existing Licence Holder Address: NOT APPLICABLE
7)	Type of applicat	tion: NEW OPERATING LICENCE	8)	Operating Licence Number: NOTAVAILABLE
9)	Vehicle Type: M		10)	1 X 15 (SEATED) + 0 (STANDING)
11)	Region: GREAT		,	
12.1	2206LS2206LS00	0054209 - UMDLOTI TO DURBAN		
	ON-RAMP M4 SO ON-RAMP M4 SO GREY STREET, WAY IN THE RE	OUTH TO DURBAN, RIGHT ORDINANCE ROAD, BEC PRINCE EDWARD STREET TAXI RANK AND RETUR VERSE DIRECTION.	, LIGHTHOUSE RO COMING LEOPOLD	TO AN AD, LEFT TANNAGER WAY, LAGOON DRIVE, LIGHTHOUSE ROAD STREET, RIGHT WARWICK AVENUE, RIGHT ALICE STREET, RIGHT REET, RIGHT OLD FORT ROAD, LEFT M4, HENCE ALONG THE SAME
12.2	2206LS2206LS00	0054210 - WATERLOO TO DURBAN		
	TO ROAD M27, M		STREET, RIGHT I	DAD, STIFANOT ROAD 20214, PYTHON ROAD, WOODPECKER ROAD NTO ORDINANCE ROAD, INTO LEOPOLD STREET, RIGHT INTO AXI RANK.
		MON ROAD 2028, CROCODILE ROAD, PLUM STREE		LOVISA ROAD, ROAD 20214, STIFANOT ROAD, ROAD 20114, LILLY TO M4 OFF – RAMP SOUTH ALONG M4 TO -
	UMHLANGA ROO ROAD M4 SOUT		BECOMING LIGHTH	IOUSE ROAD, TANNAGER WAY, LAGOON DRIVE, LIGHTHOUSE
	SECOND ALTER	NATIVE.		
	AVENUE, RIGHT	LINK ROAD, RIGHT RODGE ROAD TO M4 ON-RAM	IP ALONG M4 INTO	JE, AND TURN AROUND AT THE TAXI RANK ON ARMSTRONG STANGER STREET, RIGHT ORDINANCE ROAD, INTO LEOPOLD ET, LEFT INTO PRINCE ALFRED STREET TAXI RANK.
	RETURN ROUTE	Ξ.		
	ALONG THE ALT	FERNATIVES SET OUT ABOVE IN REVERSE.	IT INTO OLD FORT	ROAD, LEFT INTO STANGER STREET INTO M4 AND PROCEED
12.3	2206LS2206LS00	0054211 - WATERLOO TO VERULAM		
	RÓAD TO M27 A (B). FROM APPR	LONG M27 TO THE TAXI RANK IN IRELAND STREE	T AND RETURN AL ROAD, TO ROAD 20	250, ROAD 2026, LOVISA ROAD, 2028, CROCODILE ROAD, PLUM
	FIRST ALTERNA	TIVE		
		THE ROUTES AS SET OUT IN PARAGRAPHS (A) ANI RELAND STREET TAXI RANK AND RETURN ALONG		TO LOTUS ROAD, TEMPLE VALLEY, GARLAND STREET, MOSS E.
	SECOND ALTER	NATIVE		
		ANK PROCEED TO SOUTH RIDGE, WATERLOO MF	PA WAYBRIDGE, M	27 TO WATERLOO.
12.4		0054212 - WATERLOO TO PHOENIX PLAZA		
	RÓAD TO M27 T			ER ROAD, STIFANAT ROAD 20214, PYTHON ROAD, WOODPECKER Y, PROCEED ALONG PHOENIX HIGHWAY TO PHOENIX PLAZA TAXI
	20113, LEMON F		M27 TO M4 ON RA	6, LOVISA ROAD 20214, STIFANAT ROAD, ROAD 20114, LILLY ROAD MP SOUTH TO R79, OTTAWA R102 TO PHOENIX HIGHWAY, ITE.
12.5	2206LS2206LS00	0054213 - PIESANG TO KWAMASHU STATION		
		I ROAD 108466 (NEW ROAD) LEFT INTO ITHENDELI DAD TO RANK AND RETURN ALONG THE SAME RO		LA ROAD, LEFT INTO SIBISI ROAD, RIGHT BHEJANE ROAD, RIGHT
12.6	2206LS2206LS00	0054214 - PIESANG TO DURBAN		
		AD 108466 (NEW ROAD) LEFT DALMENY ROAD, LE VAY TAXI RANK, RIGHT INTO FIELD STREET, LEFT		ESS ROAD BECOMING ROAD 102 UMNGENI ROAD, SOLDIERS WAY REET TO CENTENARY ROAD RANK.
	OFF RAMP WITH	HINANDA ROAD, LEFT M21 INANDA ROAD THROUG	GH SPRINGFIELD F	CESS ROAD RIGHT BECOMING R102, M25, RIGHT ALONG N2 TO N2 PARK, RIGHT NORTH COAST ROAD, BECOMING UMNGENI ROAD, D PICKING UP OF PASSENGERS ALONG UMNGENI ROAD).
	OFF RAMPWITH	I M21 AND UMNGENI LEFT M19, INTO UMNGENI M1 LEFT INTO LEOPOLD STREET, WARWICK AVENUE	9 CONNAUGHT BF	ESS ROAD BECOMING ROAD 102 M25, RIGHT N2 ALONG N2 TO ITS RIDGE, UMNGENI ROAD SOLDIERS WAY TAXI RANK, RIGHT INTO ROAD TAXI RANK.(NO PICKING UP OF PASSENGERS ALONG

		<b>transport</b> Department: Transport Province of KwaZulu-Natal		GAZETTE LGKZNG39-2020-JAN REGION: ALL
1)	Application Nun	nber: APP0120792	2)	Gazette Number: LGKZNG39-2020-JAN
3)	Applicant: TR M ID NO. 64121157 Association: MA		4)	Applicant Address: P.O. BOX 44122 PORT SHEPSTONE
5)	Existing Licence ID NO. NOT APP	<b>Holder:</b> NOT APPLICABLE PLICABLE	6)	4240 Existing Licence Holder Address: NOT APPLICABLE
7)	Type of applicat	ion: NEW OPERATING LICENCE	8)	Operating Licence Number: NOTAVAILABLE
9)	Vehicle Type: M	INIBUS	10)	1 X 15 (SEATED) + 0 (STANDING)
11)	Region: UGU-O	GWINI		
12.1	22067A22067A00052281 - MADLALA TO PORT SHEPSTONE FROM MADLALA TAXI RANK, INTO D686, PASS KWAMHLAHLANE, MADLALA TRIBAL COURT, DENVE ZOAR, IDOMBA, DEH'S TUCK SHOP, EMOYENI STORE, KWAHULLEY AND JOKO, INTO P344 INTO N2 AND PASS MELVILLE, SUNWICH PORT, ANERLEY, SEA PARK UMTENTWENI GOLF COURSE, INTO RYDER STREET AND PROCEED INTO PORT SHEPSTONE. OFFLOAD AND RETURN ALONG FORWARD ROUTE IN RESERVE.			
12.2	220BGM22067A00193646 - KWAMADLALA TO PORT SHEPSTONE FROM KWAMADLALA TAXI RANK TO D940 PICKING UP: ST SOLANUS,SOZABE HIGH SCHOOL,KWAMABHEJE,NTIWA,GWABABENI,ESIKHALENI INTO D365 INTO P198 OFFLOAD ,AND PICK UP LOUISIANA,BASTONEDRIFT AND PROCEED ALONG P464 INTO MANDELA DRIVE DIRECT TO PORT SHEPSTONE TAXI RANK OFF LOAD AND RETURN,PICKING UP BACK TO KWAMADLALA TAXI RANK.			

		<b>transport</b> Department: Transport Province of KwaZulu-Natal		GAZETTE LGKZNG39-2020-JAN REGION: ALL
1)	Application Nur	nber: APP0120793	2)	Gazette Number: LGKZNG39-2020-JAN
3)	Applicant: TR M ID NO. 64121157 Association: MA		4)	Applicant Address: P.O BOX 44122 PORTSHEPSTONE
5)	Existing Licence ID NO. NOT APF	Holder: NOT APPLICABLE	6)	4240 Existing Licence Holder Address: NOT APPLICABLE
7)	Type of applicat	ion: NEW OPERATING LICENCE	8)	Operating Licence Number: NOTAVAILABLE
9)	Vehicle Type: M	IDIBUS	10)	1 X 21 (SEATED) + 0 (STANDING)
11)	Region: UGU-O	GWINI		
12.1	1 22067A22067A00052281 - MADLALA TO PORT SHEPSTONE FROM MADLALA TAXI RANK, INTO D686, PASS KWAMHLAHLANE, MADLALA TRIBAL COURT, DENVE ZOAR, IDOMBA, DEH'S TUCK SHOP, EMOYENI STORE, KWAHULLEY AND JOKO, INTO P344 INTO N2 AND PASS MELVILLE, SUNWICH PORT, ANERLEY, SEA PARK UMTENTWENI GOLF COURSE, INTO RYDER STREET AND PROCEED INTO PORT SHEPSTONE. OFFLOAD AND RETURN ALONG FORWARD ROUTE IN RESERVE.			
12.2	220BGM22067A00193646 - KWAMADLALA TO PORT SHEPSTONE FROM KWAMADLALA TAXI RANK TO D940 PICKING UP: ST SOLANUS,SOZABE HIGH SCHOOL,KWAMABHEJE,NTIWA,GWABABENI,ESIKHALENI INTO D365 INTO P198 OFFLOAD ,AND PICK UP LOUISIANA,BASTONEDRIFT AND PROCEED ALONG P464 INTO MANDELA DRIVE DIRECT TO PORT SHEPSTONE TAXI RANK OFF LOAD AND RETURN,PICKING UP BACK TO KWAMADLALA TAXI RANK.			

		<b>transport</b> Department: Transport Province of KwaZulu-Natal		GAZETTE LGKZNG39-2020-JAN REGION: ALL		
1)	Application Nun	nber: APP0120794	2)	Gazette Number: LGKZNG39-2020-JAN		
3)	Applicant: M DU ID NO. 74122754 Association: SIN		4)	Applicant Address: 1422 MOFOLO ROAD ASHDOWN PIETERMATZBURG KWA-ZULU NATAL 3201		
5)	Existing Licence ID NO. 39061953	e Holder: SM DUBE 330084	6)	Existing Licence Holder Address: 19 WEST STREET PIETERMARTZBURG KWA ZULU NATAL KWA-ZULU NATAL 3201		
7)	Type of applicat LICENCE	ion: DECEASED TRANSFER AND NEW OPERATING	8)	Operating Licence Number: LGKZN0403000115		
9)	Vehicle Type: M	INIBUS	10)	1 X 15 (SEATED) + 0 (STANDING)		
11)	Region: UMGUN	IGUNDLOVU				
12.1	22068T22068T00	053673 - SINATHING TO RETIEF STREET TERMINAL				
	TO RETIEF STRE	EET TERMINAL (KPC0022)		INATHING, DAMBUZA, SITEBHSINI, MR7, EDENDALE, LONGMARKET		
		DM: RETIEF STREET TERMINAL (KPC0022) VIA RETIEF, PIETE II, DAMBUZA, SINATHING, MPUNGOSE TO SINATHING TERM		IZ, WEST STREET BUS/ TAXI STATION, WEST, LOOP, EDENDALE, PUNGOSE (KPE0018).		
12.2	22068T22068T00	22068T22068T00053675 - SINATHING TO SLATTER STREET TAXI TERMINAL				
	RETIEF, PIETER OUTBOUND FRO	MARITZ TO SLATTER STREET TAXI TERMINAL (KPC0023).	RMARITZ	VATHING, DAMBUZA, SITEBHSINI, MR7, EDENDALE, LONGMARKET, Z, WEST STREET BUS/ TAXI STATION, WEST LOOP, EDENDALE, PE0018).		

		transport		GAZETTE	
2315		Department:			
		Transport		REGION: ALL	
	ASSESSMENT SALE	Province of KwaZulu-Natal		REGION: ALL	
·/	••	nber: APP0120797	2)	Gazette Number: LGKZNG39-2020-JAN	
	Applicant: MP N ID NO. 67070352		4)	Applicant Address: P O BOX 205	
	Association: IXC	OPO & DISTRICT TAXI ASSOCIATION		ΙΧΟΡΟ	
				3276	
	Existing Licence ID NO. NOT APP		6)	Existing Licence Holder Address: NOT APPLICABLE	
	ID NO. NOT AFF			NOT AFFLICABLE	
7)	Type of applicat	ion: NEW OPERATING LICENCE	8)	Operating Licence Number: NOTAVAILABLE	
9)	Vehicle Type: M	INIBUS	10)	1 X 15 (SEATED) + 0 (STANDING)	
11)	Region: SISONK	Æ			
12.1	22069U22068T10	051090 - IXOPO TO PIETERMARITZBURG			
	RICHMOND, THO TURN RIGHT INT	ORNVILLE INTO ALEXANDER ROAD, PIETERMARITZI TO LANGALIBALELE (LONGMARKET) STREET, TURN	BURG TURN LEFT	CROSSING UMKOMAAS RIVER BRIDGE; PASS OUTSIDE DURBAN ROAD - CHIEF ALBERT LUTHULI (COMMERCIAL) STREET, IOFF STREET, INTO PROFESSOR NYEMBEZI (SYMMONDS) CENTER	
12.2		RETURN TO IXOPO USING THE SAME ROUTE.			
				ONNYBROOK VILLAGE TO BLAZIUS STORE, WITH PICKING &	
12.3		ASSENGERS AND RETURN TO IXOPO TAXI RANK U 0051092 - IXOPO TO HIGHFLATS	SING THE SAME	ROUTE.	
	FROM IXOPO TA	XI RANK TURN RIGHT INTO P312 ROAD, AFTER 2KN	/I TURN RIGHT IN	TO P 22-2 ROAD TO HIGHFLATS AND ABOUT 25KM FROM IXOPO	
		) THE HIGHFLATS TAXI RANK. PICKING-UP AND DR( S THE FORWARD ROUTE.	OPPING OFF OF F	PASSENGERS ALONG THE ROUTE. RETURN TO IXOPO USING THE	
12.4	22069U22069U00	0051094 - IXOPO TO EMASAMINI			
	FROM IXOPO TAXI RANK RIGHT INTO P312 ROAD 1KM TURN LEFT INTO P23–1 ROAD ABOUT 25KM TURN RIGHT INTO P114 ROAD OR ALTERNATIVE ROAD P507 INTO P531 TO HELLA ROAD OR D166 SODO STORE OR D232 GOYINTABA KRALL EMASAMINI. PICKING AND DROPPING PASSENGERS ALONG THE ROUTE. RETURN TO IXOPO USING THE SAME ROUTE				
12.5	22069U22069U00	0051095 - IXOPO TO HLANGANANI			
		XI RANK TURN RIGHT INTO P312 ROAD AFTER 1 KN 607,P114,D295. PICKING AND DROPPING OF PASSEN		O P23–1 ROAD AND ALTERNATIVE ROAD TO HE ROUTE. RETURN ROUTE TO IXOPO USING THE SAME ROUTE.	
12.6	22069U22069U00	0051096 - IXOPO TO LUFAFA			
		XI RANK TURN RIGHT INTO P23–1 ROAD AFTER 15 0 INTO LUFAFA. PICKING AND DROPPING PASSENC		NTO D64 ROAD AND ALTERNATIVE ROAD INTO LUFAFA A3394, ROUTE. RETURN TO IXOPO IS THE SAME ROUTE.	
12.7	22069U22069U00	0051097 - IXOPO TO MADZIKANE			
	P122 ROAD AND PASSENGERS),	6KM INTO P46 ROAD TO P8-3 ROAD TURN LEFT FR	OM P89 ROAD IN	D P231 ROAD ABOUT 30KM ON THE P231 ROAD TURN LEFT INTO TO CREIGHTON VILLAGE (PICKING AND DROPPING OF AND DROPPING PASSNGERS ALONG THE ROUTE. RETURN TO	
12.8	22069U22069U00	0051098 - IXOPO TO MAHEHLE			
	ROAD AFTER AE		M TURN RIGHT IN	D P23?1 ROADAMD AFTER ABOUT 30KM TURN LEFT INTO P122 ITO D724 ROAD TO MAHEHLE. PICKING ND DROPPING OF	
12.9	22069U22069U00	0051099 - IXOPO TO EMAZABEKWENI			
	ROAD ABOUT 8			RIGHT INTO P222 ROAD ABOUT 20KM TURN RIGHT INTO P112 G AND DROPPING PASSENGERS ALONG THE ROUTE. RETUN TO	
12.10	22069U22069U00	0051100 - IXOPO TO NOKWEJA			
	10KM AND TURN		ND TURN LEFT IN	IT 3KM TO THE P5 ROAD TURN RIGHT AND PROCEED ABOUT ITO D310 AND D309 ROAD TO NOKWEJA. PICKING AND DROPPING	
12.11	22069U22069U00	0051102 - IXOPO TO SANDANEZWE FARM			
	INTO D818 TO SA	ANDANEZWE FARM. NO PICKING AND DROPPING P		ROAD ABOUT 40KM TURN RIGHT INTO D308 AND 5KM TURN LEFT ING THE ROUTE. RETURN TO IXOPO USING THE SAME ROUTE.	
12.12	FROM IXOPO TA PROCEED TO SH			ROSSING UMKOMAAS RIVER BRIDGE INTO RICHMOND AND NND DROPPING PASSENGERS ALONG THE ROUTE. RETURN TO	
12.13	22069U2206LS10	051133 - IXOPO TAXI RANK TO DURBAN.			
	FROM IXOPO RANK, TURN RIGHT INTO P312 ROAD, TURN TO LEFT P5-2 ROAD (R 56) CROSSING UMKOMAAS RIVER BRIDGE; PASS RICHMOND, THORNVILLE INTO DURBAN ROAD, INTO N3, PASS TOLLGATE, INTO OLD DUTCH ROAD, LEFT INTO MARKET STREET, PASS BEREA RAILWAY STATION, LEFT INTO WEST STREET, LEFT INTO BROOK STREET RANK 68B. OFFLOAD LOAD AND RETURN ALONG FORWARD ROUTE IN REVERSE.				

		<b>transport</b> Department: Transport Province of KwaZulu-Natal		GAZETTE LGKZNG39-2020-JAN REGION: ALL	
1)	Application Num	nber: APP0120801	2)	Gazette Number: LGKZNG39-2020-JAN	
3)	Applicant: SP DI ID NO. 81030355	UBE	4)	Applicant Address: 57 AVOCA RD EFFINGHAM HEIGHTS KWAZULU NATAL 4051	
	Existing Licence ID NO. NOT APP	e Holder: NOT APPLICABLE PLICABLE	6)	Existing Licence Holder Address: NOT APPLICABLE	
7)	Type of applicat	tion: NEW OPERATING LICENCE	8)	Operating Licence Number: NOTAVAILABLE	
9)	Vehicle Type: M	INIBUS	10)	1 X 0 (SEATED) + 0 (STANDING)	
11)	Region: GREAT	ER NORTH			
12.1	1       2206LS2206LS00054209 - UMDLOTI TO DURBAN         FROM APPROVED RANK ON M27 (PREVIOUSLY ROAD 96) AT CALTEX GARAGE, M27 TO AN         ON-RAMP M4 SOUTH, LEFT M4 SOUTH UMHLANGA ROCKS DRIVE, LIGHTHOUSE ROAD, LEFT TANNAGER WAY, LAGOON DRIVE, LIGHTHOUSE ROAD         ON-RAMP M4 SOUTH TO DURBAN, RIGHT ORDINANCE ROAD, BECOMING LEOPOLD STREET, RIGHT WARWICK AVENUE, RIGHT ALICE STREET, RIGHT         GREY STREET, PRINCE EDWARD STREET TAXI RANK AND RETURN, LEFT FIELD STREET, RIGHT OLD FORT ROAD, LEFT M4, HENCE ALONG THE SAME         WAY IN THE REVERSE DIRECTION.				
12.2	2206LS2206LS00	0054211 - WATERLOO TO VERULAM			
	RÓAD TO M27 AI (B). FROM APPR	LONG M27 TO THE TAXI RANK IN IRELAND STREET AND RET	URN AL	250, ROAD 2026, LOVISA ROAD, 2028, CROCODILE ROAD, PLUM	
	FIRST ALTERNA	TIVE			
		HE ROUTES AS SET OUT IN PARAGRAPHS (A) AND (B) ALON RELAND STREET TAXI RANK AND RETURN ALONG THE SAMI		TO LOTUS ROAD, TEMPLE VALLEY, GARLAND STREET, MOSS E.	
	SECOND ALTER	NATIVE			
	IRELAND TAXI R	ANK PROCEED TO SOUTH RIDGE, WATERLOO MPA WAYBR	DGE, M2	27 TO WATERLOO.	
12.3	2206LS2206LS00	0054213 - PIESANG TO KWAMASHU STATION			
		ROAD 108466 (NEW ROAD) LEFT INTO ITHENDELE DRIVE IN AD TO RANK AND RETURN ALONG THE SAME ROUTE.	TO NYA	LA ROAD, LEFT INTO SIBISI ROAD, RIGHT BHEJANE ROAD, RIGHT	
12.4	2206LS2206LS00	0054214 - PIESANG TO DURBAN			
		AD 108466 (NEW ROAD) LEFT DALMENY ROAD, LEFT NTUZU (AY TAXI RANK, RIGHT INTO FIELD STREET, LEFT INTO LEOF		ESS ROAD BECOMING ROAD 102 UMNGENI ROAD, SOLDIERS WAY REET TO CENTENARY ROAD RANK.	
	OFF RAMP WITH		FIELD F	CESS ROAD RIGHT BECOMING R102, M25, RIGHT ALONG N2 TO N2 YARK, RIGHT NORTH COAST ROAD, BECOMING UMNGENI ROAD, D PICKING UP OF PASSENGERS ALONG UMNGENI ROAD).	
	OFF RAMPWITH	M21 AND UMNGENI LEFT M19, INTO UMNGENI M19 CONNAL LEFT INTO LEOPOLD STREET, WARWICK AVENUE TO CENTR	IGHT BR	ESS ROAD BECOMING ROAD 102 M25, RIGHT N2 ALONG N2 TO ITS IDGE, UMNGENI ROAD SOLDIERS WAY TAXI RANK, RIGHT INTO ROAD TAXI RANK.(NO PICKING UP OF PASSENGERS ALONG	

		transport		GAZETTE	
2		Department:			
		Transport <b>Province of KwaZulu-Natal</b>		REGION: ALL	
	SAME	<ul> <li>Bostovendologia ukotra deruka, savenen al verdani olio al contrologialismi antani (Sakarenzola,</li> </ul>			
1) 3)	Application Nur Applicant: T MB	nber: APP0120804 ONGWA	2) 4)	Gazette Number: LGKZNG39-2020-JAN Applicant Address:	
, , , , , , , , , , , , , , , , , , ,	ID NO. 7202095		-1)	P.O.BOX 346 IXOPO	
				TBC KWA-ZULU NATAL 3276	
5)	Existing Licence ID NO. NOT APP	e Holder: NOT APPLICABLE PLICABLE	6)	Existing Licence Holder Address: NOT APPLICABLE	
7)	Type of applicat	tion: NEW OPERATING LICENCE	8)	Operating Licence Number: NOTAVAILABLE	
9)	Vehicle Type: M Region: SISON		10)	1 X 14 (SEATED) + 0 (STANDING)	
11)		NE 2051090 - IXOPO TO PIETERMARITZBURG			
12.1				) CROSSING UMKOMAAS RIVER BRIDGE; PASS OUTSIDE	
	RICHMOND, THO TURN RIGHT IN	ORNVILLE INTO ALEXANDER ROAD, PIETERM	ARITZBURG TURN LEF	T DURBAN ROAD - CHIEF ALBERT LUTHULI (COMMERCIAL) STREET, HOFF STREET, INTO PROFESSOR NYEMBEZI (SYMMONDS) CENTER	
12.2	22069U22069U0	0051091 - IXOPO TO BLAZIUS STORE			
		XXI RANK, TURN RIGHT INTO P 312, TURN LEF PASSENGERS AND RETURN TO IXOPO TAXI R		OONNYBROOK VILLAGE TO BLAZIUS STORE, WITH PICKING & ROUTE.	
12.3	22069U22069U0	0051092 - IXOPO TO HIGHFLATS			
	TURN LEFT INTO	AXI RANK TURN RIGHT INTO P312 ROAD, AFTE D THE HIGHFLATS TAXI RANK. PICKING-UP AN S THE FORWARD ROUTE.	ER 2KM TURN RIGHT IN ND DROPPING OFF OF	ITO P 22-2 ROAD TO HIGHFLATS AND ABOUT 25KM FROM IXOPO PASSENGERS ALONG THE ROUTE. RETURN TO IXOPO USING THE	
12.4	22069U22069U0	0051094 - IXOPO TO EMASAMINI			
	FROM IXOPO TAXI RANK RIGHT INTO P312 ROAD 1KM TURN LEFT INTO P23–1 ROAD ABOUT 25KM TURN RIGHT INTO P114 ROAD OR ALTERNATIVE ROAD P507 INTO P531 TO HELLA ROAD OR D166 SODO STORE OR D232 GOYINTABA KRALL EMASAMINI. PICKING AND DROPPING PASSENGERS ALONG THE ROUTE. RETURN TO IXOPO USING THE SAME ROUTE				
12.5	22069U22069U0	0051095 - IXOPO TO HLANGANANI			
	FROM IXOPO TA HLANGANANI,P	AXI RANK TURN RIGHT INTO P312 ROAD AFTE 507,P114,D295. PICKING AND DROPPING OF P	R 1 KM TURN LEFT INT ASSENGERS ALONG T	O P23–1 ROAD AND ALTERNATIVE ROAD TO HE ROUTE. RETURN ROUTE TO IXOPO USING THE SAME ROUTE.	
12.6	22069U22069U0	0051096 - IXOPO TO LUFAFA			
	A3391 AND A339	00 INTO LUFAFA. PICKING AND DROPPING PA		INTO D64 ROAD AND ALTERNATIVE ROAD INTO LUFAFA A3394, E ROUTE. RETURN TO IXOPO IS THE SAME ROUTE.	
12.7		0051097 - IXOPO TO MADZIKANE			
	P122 ROAD AND PASSENGERS),	6KM INTO P46 ROAD TO P8-3 ROAD TURN LE	EFT FROM P89 ROAD IN	D P231 ROAD ABOUT 30KM ON THE P231 ROAD TURN LEFT INTO ITO CREIGHTON VILLAGE (PICKING AND DROPPING OF AND DROPPING PASSNGERS ALONG THE ROUTE. RETURN TO	
12.8	22069U22069U0	0051098 - IXOPO TO MAHEHLE			
	ROAD AFTER A		AD 3KM TURN RIGHT I	O P23?1 ROADAMD AFTER ABOUT 30KM TURN LEFT INTO P122 NTO D724 ROAD TO MAHEHLE. PICKING ND DROPPING OF	
12.9	22069U22069U0	0051099 - IXOPO TO EMAZABEKWENI			
	ROAD ABOUT 8			RIGHT INTO P222 ROAD ABOUT 20KM TURN RIGHT INTO P112 IG AND DROPPING PASSENGERS ALONG THE ROUTE. RETUN TO	
12.10	22069U22069U0	0051100 - IXOPO TO NOKWEJA			
	10KM AND TURN		0KM AND TURN LEFT II	JT 3KM TO THE P5 ROAD TURN RIGHT AND PROCEED ABOUT NTO D310 AND D309 ROAD TO NOKWEJA. PICKING AND DROPPING	
12.11	22069U22069U0	0051102 - IXOPO TO SANDANEZWE FARM			
				I ROAD ABOUT 40KM TURN RIGHT INTO D308 AND 5KM TURN LEFT DNG THE ROUTE. RETURN TO IXOPO USING THE SAME ROUTE.	
12.12	FROM IXOPO TA PROCEED TO S			CROSSING UMKOMAAS RIVER BRIDGE INTO RICHMOND AND AND DROPPING PASSENGERS ALONG THE ROUTE. RETURN TO	
12.13	22069U2206LS1	0051133 - IXOPO TAXI RANK TO DURBAN.			
	FROM IXOPO RANK, TURN RIGHT INTO P312 ROAD, TURN TO LEFT P5-2 ROAD (R 56) CROSSING UMKOMAAS RIVER BRIDGE; PASS RICHMOND, THORNVILLE INTO DURBAN ROAD, INTO N3, PASS TOLLGATE, INTO OLD DUTCH ROAD, LEFT INTO MARKET STREET, PASS BEREA RAILWAY STATION, LEFT INTO WEST STREET, LEFT INTO BROOK STREET RANK 68B. OFFLOAD LOAD AND RETURN ALONG FORWARD ROUTE IN REVERSE.				



### GAZETTE LGKZNG39-2020-JAN

REGION: ALL

12.14 22069U3202D410051093 - IXOPO TO UMZIMKULU

FROM IXOPO TAXI RANK TURN THE LEFT INTO P312 ROAD AFTER 2KM TURN INTO P408 ROAD AND TURN RIGHT INTO P5–1 ROAD AND PROCEED AND TUN LEFT INTO UMZIMKULU TAXI RANK. PICKING AND DROPPING OF PASSENGERS ALONG THE ROUTE. RETURN ROUTE TO IXOPO USING THE SAME ROUTE

		<b>transport</b> Department: Transport Province of KwaZulu-Natal		GAZETTE LGKZNG39-2020-JAN REGION: ALL
1)	Application Nun	nber: APP0120806	2)	Gazette Number: LGKZNG39-2020-JAN
3)	Applicant: SM N ID NO. 65070956 Association: NC	570087	4)	Applicant Address: PO BOX 541 CATO RIDGE 3680
5)	Existing Licence ID NO. NOT APP	• Holder: NOT APPLICABLE LICABLE	6)	Existing Licence Holder Address: NOT APPLICABLE
7)	Type of applicat	ion: NEW OPERATING LICENCE	8)	Operating Licence Number: NOTAVAILABLE
9)	Vehicle Type: O	THER	10)	1 X 0 (SEATED)
11)	Region: UMGUN	GUNDLOVU		
12.1	KZPRERC2814033 - from kwanyavu reserve ta the magisterial district of camperdown to any pre arranged pick up points within kwazulu natal			

	E T	<b>Fransport</b> Department: Transport Province of KwaZulu-Natal		GAZETTE LGKZNG39-2020-JAN REGION: ALL
1)	Application Number	er: APP0120817	2)	Gazette Number: LGKZNG39-2020-JAN
3)	ID NO. 7806075041	ENT KHULEKANI NDABA 080 SVILLE TAXI ASSOCIATION	4)	Applicant Address: P.O BOX 21 BERGVILLE 3350
5)	Existing Licence H ID NO. 5206130452		6)	Existing Licence Holder Address: PO BOX 397 BERGVILLE KWAZULU-NATAL 3350
7)	Type of applicatior	: NORMAL TRANSFER	8)	Operating Licence Number: LGKZN0303000629
9)	Vehicle Type: MINI	BUS	10)	1 X 15 (SEATED) + 0 (STANDING)
11)	Region: UTHUKEL	A		
12.1	1 2202F72202ER00047602 - ZWELISHA- BERGVILLE FROM ZWELISHA TAXI RANK, STRAIGHT WITH P288, TURN RIGHT TO A32886 TO RESERVE B AND RETURN, JOIN D1378, TURN RIGHT TO D1379 AND JOIN P288, TURN RIGHT TO P340, TURN LEFT TO KINGSWAY, TURN RIGHT TO TATHAM, TURN LEFT TO WEST STREET, LEFT TO BERGVILLE TAXI RANK, DIRECT AND RETURN ON THE SAME ROUTE.			

		transport Department:		GAZETTE
4	ALSO ALLE SUST	Transport Province of KwaZulu-Natal		REGION: ALL
1)	Application Nun	nber: APP0120826	2)	Gazette Number: LGKZNG39-2020-JAN
3)	Applicant: GW N ID NO. 46121254 Association: IX(		4)	<b>Applicant Address:</b> P O BOX 346 IXOPO KWAZULU-NATAL
5)	Existing Licence ID NO. NOT APF	e Holder: NOT APPLICABLE PLICABLE	6)	3276 Existing Licence Holder Address: NOT APPLICABLE
7)	Type of applicat	ion: NEW OPERATING LICENCE	8)	Operating Licence Number: NOTAVAILABLE
9)	Vehicle Type: M	INIBUS	10)	1 X 15 (SEATED) + 0 (STANDING)
11)	Region: SISON	KE		
12.1	22069U22068T10	0051090 - IXOPO TO PIETERMARITZBURG		
	RICHMOND, THO TURN RIGHT IN	DRNVILLE INTO ALEXANDER ROAD, PIETERMARIT	ZBURG TURN LEFT	CROSSING UMKOMAAS RIVER BRIDGE; PASS OUTSIDE DURBAN ROAD - CHIEF ALBERT LUTHULI (COMMERCIAL) STREET, HOFF STREET, INTO PROFESSOR NYEMBEZI (SYMMONDS) CENTER
12.2	22069U22069U0	0051091 - IXOPO TO BLAZIUS STORE		
		XI RANK, TURN RIGHT INTO P 312, TURN LEFT TC PASSENGERS AND RETURN TO IXOPO TAXI RANK		ONNYBROOK VILLAGE TO BLAZIUS STORE, WITH PICKING & ROUTE.
12.3	22069U22069U0	0051092 - IXOPO TO HIGHFLATS		
	TURN LEFT INTO	XI RANK TURN RIGHT INTO P312 ROAD, AFTER 2½ ) THE HIGHFLATS TAXI RANK. PICKING-UP AND DI S THE FORWARD ROUTE.	km turn right in Ropping off of F	TO P 22-2 ROAD TO HIGHFLATS AND ABOUT 25KM FROM IXOPO PASSENGERS ALONG THE ROUTE. RETURN TO IXOPO USING THE
12.4	22069U22069U0	0051094 - IXOPO TO EMASAMINI		
	FROM IXOPO TAXI RANK RIGHT INTO P312 ROAD 1KM TURN LEFT INTO P23–1 ROAD ABOUT 25KM TURN RIGHT INTO P114 ROAD OR ALTERNATIVE ROAD P507 INTO P531 TO HELLA ROAD OR D166 SODO STORE OR D232 GOYINTABA KRALL EMASAMINI. PICKING AND DROPPING PASSENGERS ALONG THE ROUTE. RETURN TO IXOPO USING THE SAME ROUTE			
12.5	22069U22069U0	0051095 - IXOPO TO HLANGANANI		
	FROM IXOPO TA HLANGANANI,P	XI RANK TURN RIGHT INTO P312 ROAD AFTER 1 H 507,P114,D295. PICKING AND DROPPING OF PASSI	KM TURN LEFT INT ENGERS ALONG TH	O P23–1 ROAD AND ALTERNATIVE ROAD TO HE ROUTE. RETURN ROUTE TO IXOPO USING THE SAME ROUTE.
12.6	22069U22069U0	0051096 - IXOPO TO LUFAFA		
				NTO D64 ROAD AND ALTERNATIVE ROAD INTO LUFAFA A3394, ROUTE. RETURN TO IXOPO IS THE SAME ROUTE.
12.7	22069U22069U0	0051097 - IXOPO TO MADZIKANE		
	P122 ROAD AND PASSENGERS),	6KM INTO P46 ROAD TO P8-3 ROAD TURN LEFT F	ROM P89 ROAD IN	) P231 ROAD ABOUT 30KM ON THE P231 ROAD TURN LEFT INTO TO CREIGHTON VILLAGE (PICKING AND DROPPING OF AND DROPPING PASSNGERS ALONG THE ROUTE. RETURN TO
12.8	22069U22069U0	0051098 - IXOPO TO MAHEHLE		
	ROAD AFTER A		3KM TURN RIGHT IN	D P23?1 ROADAMD AFTER ABOUT 30KM TURN LEFT INTO P122 NTO D724 ROAD TO MAHEHLE. PICKING ND DROPPING OF
12.9	22069U22069U0	0051099 - IXOPO TO EMAZABEKWENI		
	ROAD ABOUT 8			RIGHT INTO P222 ROAD ABOUT 20KM TURN RIGHT INTO P112 IG AND DROPPING PASSENGERS ALONG THE ROUTE. RETUN TO
12.10	22069U22069U0	0051100 - IXOPO TO NOKWEJA		
	10KM AND TURN		AND TURN LEFT IN	IT 3KM TO THE P5 ROAD TURN RIGHT AND PROCEED ABOUT ITO D310 AND D309 ROAD TO NOKWEJA. PICKING AND DROPPING
12.11	22069U22069U0	0051102 - IXOPO TO SANDANEZWE FARM		
				ROAD ABOUT 40KM TURN RIGHT INTO D308 AND 5KM TURN LEFT ING THE ROUTE. RETURN TO IXOPO USING THE SAME ROUTE.
12.12	FROM IXOPO TA PROCEED TO SI			CROSSING UMKOMAAS RIVER BRIDGE INTO RICHMOND AND AND DROPPING PASSENGERS ALONG THE ROUTE. RETURN TO
12.13	22069U3202D410	0051093 - IXOPO TO UMZIMKULU		
				408 ROAD AND TURN RIGHT INTO P5-1 ROAD AND PROCEED AND ALONG THE ROUTE. RETURN ROUTE TO IXOPO USING THE SAME

Sec.		transport Department:		GAZETTE
4		Transport Province of KwaZulu-Natal		REGION: ALL
1)	Application Num	nber: APP0120829	2)	Gazette Number: LGKZNG39-2020-JAN
3)	Applicant: NC LI ID NO. 45050705 Association: UN		4)	Applicant Address: P O BOX 84 UMZIMKHULU KWA-ZULU NATAL 3297
5)	Existing Licence ID NO. NOT APP	• Holder: NOT APPLICABLE LICABLE	6)	Existing Licence Holder Address: NOT APPLICABLE
7)	Type of applicat	ion: NEW OPERATING LICENCE	8)	Operating Licence Number: NOTAVAILABLE
9)	Vehicle Type: M	INIBUS	10)	1 X 15 (SEATED) + 0 (STANDING)
11)	Region: SISONK	Æ		
12.1	CLYDESDALE PF RIGHT TO RIETV TURN LEFT AT M	ROCEED AND PASS IBISI TOWNSHIP PROCEED AND PAS LEI TAXI RANK AND HOSPITAL THERE ARE DROP-OFF AI	S RIETVLEI ND PICK-UP AND TURN	MKULU TAXI RANK TURN RIGHT JOIN R56 PROCEED AND PASS SECONDARY SENIOR SECONDARY SCHOOL PROCEED AND TURN 'S RETURN BACK AND TURN RIGHT JOIN R56 PROCEED ABND RIGHT JOIN MARCHISON STREET AND CROSS MASGRAVE ID RETURN ON THE SAME ROUTE.
12.2	PROCEED AND F		ARHENI JU	CEED PASS CLYDSDALE J.S.S. PROCEED AND PASS IBISI/ SHIP CTION PROCEED AND TURN RIGHT JOIN R56, PASS WIMPY D TAXI RANK AND RETURN ON THE SAME ROUTE.
12.3	FROM UMZIMKU TURN RIGHT JOI		CEED AND 1	AND PASS IBISI TOWNSHIP,RIETVLEI LOCATION PROCEED AND TURN LEFT JOIN R56 PASS CEDAVILLE PROCEED AND TURN RIGHT FE.
12.4	3100LL22068T10	047952 - UMZIMKULU - PIETERMARITZBURG		
	JOIN ALEXANDE		OCEED TU	ASS RICHMOND PROCEED AND PASS THORNVILLE PROCEED AND RN RIGHT JOIN LANGALIBALELE STREET PROCEED TURN LEFT FURN ON THE SAME ROUTE.
12.5	3100LL2206LS10047062 - UMZIMKHULU TO DURBAN UMZIMKHULU TAXI RANK TURN LEFT JOIN R56 PROCEED PASS IXOPO PASS RICHMOND PROCEED AND TURN RIGHT JOIN UMLAAS ROAD AND JOIN N3 PASS CAMPERDOWN PASS MARIAN HILL TOLL PLAZA PROCEED AND TURN LEFT TO M1 RICHMOND ROAD OFF RAMP TURN LEFT TO RICHMOND ROAD PROCEED JOIN M31 OLD MAIN ROAD (DROP OFF) AND PROCEED AND TURN RIGHT TO CROMPTON ROAD TURN LEFT TO M13 PROCEED AND TURN RIGHT TO BEREA ROAD JOIN WEST STREET AND TURN LEFT TO BROOK ROAD AND TURN TO DURBAN THEATRE LANE TAXI RANK.			
	JOIN N3 TAKE M	13 OFF RAMP PROCEED ON M13 TURN LEFT TO M31 OLE IN N3 PROCEED TURN RIGHT TO BEREA ROAD JOIN WES	MAIN ROA	R56 PASS IXOPO,PASS RICHMOND TURN RIGHT TO UMLAAS ROAD D (DROP OFF PROCEED AND TURN RIGHT TO CROMPTON TURN AND TURN LEFT TO BROOK ROAD AND TURN RIGHT TO DURBAN
		SS CAMPER DOWN TURN LEFT TO UMLAAS ROAD TURN		TO RUSSELL STREET TURN LEFT TO PINE STREET JOIN N3 PASS 56 PASS RICHMOND PASS IXOPO PROCEED TURN RIGHT TO
12.6	3100LL3100LI100	47063 - UMZIMKULU - UMTATA		
	RIETVLEI LOCAT	ION AND HOSPITAL PROCEED AND TURN LEFT JOIN N2	PASS MT. A D PASS NOF	I PROCEED AND PASS IBISI LOCATION PROCEED AND PASS YLIFF PASS MT. FRERE. THERE ARE DROP OFFS, PASS QUMBU. RTH CREST CROSS UMTATA BRIDGE PROCEED AND TURN RIGHT. ITE.
12.7	3100LL3100LL00	047956 - UMZIMKULU - RIETVLEI		
	PICK-UPS PASS KWAZULU AND S MATUGULU BRIE & PICK-UPS) PR PICKUPS) PROC & PICK-UPS) PROC	STRAL HOEK BRANCH (DROP-OFF & PICK-UPS) PROCEE SLOVAS (DROP-OFFS & PICK-UPS) PROCESS TO DUZE & OGE,TO MLOZANA (DROP-OFFS &PICK-UPS) PROCEED AI OCEED & CROSS ELUCINGWENI BRIDGE TO KOKSHILL S EED TO KWANKOSI STOP (DROP-OFFS & PICK-UPS) PRO	D TO ELUTI S.DAMOYI ND CROSS TOP (DROF CESS & PA S. PROCEED	SDALE PASS MABHOLIDI BRANCH AND THERE ARE DROP-OFFS & HUMENI THERE ARE (DROP-OFFS & PICK UPS) PROCESS TO THERE ARE (DROP-OFFS & PICK-UPS) PROCEED AND CROSS IBISI LOCATION TO ESIMPINTSHWENI & ESIHLAHLENI (DROP-OFFS -OFF & PICKUPS) PROCEED TO KWANKOSI STOP (DROP-OFF & SS GRAVE YARD TO PHOLAPAKI & MAHOBE BRANCH (DROP-OFFS ) AND CROSS DONKERHOEK BRIDGE & PASS BRIDGE PASS
12.8	HOPEWELL BRA TAXI RANK AND			CEED AND PASS CARISBROOK STATION PROCEED AND PASS AND SCHOOL PROCEED AND PASS KFC AND TURN RIGHT TO IXOPO

5		transport		GAZETTE		
		Transport		LGKZNG39-2020-JAN REGION: ALL		
	SARA	Province of KwaZulu-Natal				
1) 3)	Application Number: APP0120835 Applicant: CM MTHETHWA ID NO. 6211085342084 Association: VRYHEID TAXI ASSOCIATION		2) 4)	Gazette Number: LGKZNG39-2020-JAN Applicant Address: P.O BOX 2212 VRHEID KWAZULU-NATAL		
5)	Existing Licence ID NO. NOT APP	e Holder: NOT APPLICABLE LICABLE	6)	3100 Existing Licence Holder Address: NOT APPLICABLE		
7)	Type of applicat	tion: NEW OPERATING LICENCE	8)	Operating Licence Number: NOTAVAILABLE		
9)	Vehicle Type: M	IINIBUS	10)	1 X 15 (SEATED) + 0 (STANDING)		
11)	Region: ZULUL/					
12.1		0047700 - VRYHEID PLAZA TAXI RANK TO DUN				
		PLAZA TAXI RANK, TURN RIGHT INTO CHURCI RN RIGHT INTO DUNDEE TAXI RANK AND RETL		ALONG CHURCH STREET, JOIN R34 BECOMING R33, INTO AND		
	RETURN JOURN	IEY: SAME AS FORWARD JOURNEY.				
12.2	2100M121005B1	2100M121005B10047696 - VRYHEID PLAZA TAXI RANK TO EMPANGENI				
	FROM VRYHEID PLAZA TAXI RANK IN VRYHEID INTO STRETCH CRESCENT, TURN LEFT INTO EAST STREET INTO R34 AND CONTINUE WITH THE SAME ROAD, PASS MELMOTH TURN LEFT TO NKWALINI, CONTINUE THE SAME ROAD AND TURN RIGHT INTO EMPANGENI TAXI RANK AND RETURN. RETURN JOURNEY: SAME AS FORWARD JOURNEY.					
12.3	2100M12100F51	0047694 - VRYHEID PLAZA TAXI RANK TO NEW	CASTLE.			
	FROM VRYHEID TAXI RANK INTO CHURCH STREET,INTO R33 TURN RIGHT AT BLOOD RIVER, PASS UTRCHT, THEN TURN LEFT INTO R23 THEN TURN RIGHT AND JOINING ALLEN STREET, PROCEED INTO NEWCASTLE TAXI RANK AND RETURN.					
		NEY: SAME AS FORWARD JOURNEY.				
12.4	FROM VRYHEID	0047698 - VRYHEID PLAZA TO PONGOLA PLAZA TAXI RANK INTO STRETCH CRESCENT I LEFT INTO N2 AND PROCEED UNTIL REACHIN		9, CONTINUE ALONG R69, PASS LOUWSBURG, CONTINUE ALONG NK, AND RETURN.		
49.5	RETURN JOURNEY: SAME AS FORWARD.					
12.5	FROM VRYHEID	2100M12100M100047987 - VRYHEID PLAZA TO SKOLBERG FROM VRYHEID PLAZA TAXI RANK INTO CHURCH STREET, TURN RIGHT INTO EMMET STREET, JOIN R33, CONTINUE WITH THE SAME ROAD AND TURN				
12.6	LEFT INTO SKOLBERG TAXI RANK AND RETURN. 2100M12206KG10047701 - VRYHEID PLAZA TAXI RANK TO MSAHWENI TAXI RANK					
	FROM VRYHEID PLAZA TAXI RANK TO MSAHWENI TAXI RANK FROM VRYHEID PLAZA TAXI RANK IN VRYHEID INTO STRETCH CRESCENT ROAD, TURN LEFT INTO R69, CONTINUE AND TURN RIGHT INTO P274, CONTINUE AND PASS MNYATHI POST OFFICE AND CONTINUE TO MSAHWENI STORE TAXI RANK AND RETURN.					
12.7	2100M12206LS1	0047697 - VRYHEID PLAZA TAXI RANK TO DURI	BAN			
	PASS GINGINDL AND TURN RIGH INTO UMGENI R	OVU TILL JOIN N2 PROCEED ALONG N2, PASS	BALLITO THEN CONT ROAD, CONTINUE INT	UE ALONG R34, PASS MELMOTH JOINING R66, PASS ESHOWE, INUE ALONG THE COAST THEN TURN LEFT INTO UMGENI ROAD O NEW MARKET TURN INTO OLD FORT ROAD THEN TURN LEFT		
12.8	2100M12206YW	10047695 - VRYHEID PLAZA TAXI RANK TO MAH	ILABATHINI			
		AXI RANK INTO CHURCH STREET, INTO R34 CO TO MAHLABATHINI THEN PROCEED TO MASHO		ME ROAD TURN LEFT INTO R66 AND CONTINUE WITH R66, THEN ETURN USING THE SAME ROUTE		
12.9	2100M12207J500	0047986 - VRYHEID PLAZA TO DANNY DALTON				
	DALTON AND R	ETURN ALONG THE SAME ROUTE.		ME ROAD, JOIN R34, CONTINUE WITH THE SAME ROAD, TO DANNY		
12.10	FROM VRYHEID			TO R69, TURN LEFT INTO P34/4, CONTINUE WITH THE SAME ROAD		
	RETURN.	IT INTO PAULPIETTERSBURG TAXI RANK.				
	FROM VRYHEID TURN RIGHT IN	PLAZA TAXI RANK, INTO CHURCH STREET, TU TO PAULPIETTERSBURG TAXI RANK AND RETI IEY: SAME AS FORWARD JOURNEY.		ET STREET, JOIN R33, CONTINUE WITH THE SAME ROAD AND		
12.11		0047693 - VRYHEID PLAZA TAXI RANK TO NONC	GOMA			
	R618, PASS NGO ROUTE	FROM VRYHEID PLAZA TAXI RANK INTO STRETCH CRESCENT ROAD, TURN LEFT INTO R66, CONTINUE WITH THE SAME ROAD, TURN RIGHT INTO R618, PASS NGOME POLICE STATION THEN TURN RIGHT INTO R66, PROCEED ALONG R66 INTO NONGOMA TAXI RANK AND RETURN USING THE SAME				
12.12	2207J52100M100	2207J52100M100047988 - VRYHEID PLAZA TO HLOBANE.				
	FROM VRYHEID PLAZA TAXI RANK INTO STRETCH CRESCENT ROAD, TURN LEFT INTO R69 AND TURN RIGHT INTO P49 AND PROCEED TO HLOBANE TAXI RANK.					

		<b>transport</b> Department: Transport Province of KwaZulu-Natal	GAZETTE LGKZNG39-2020-JAN REGION: ALL	
12.13	2207J52202DH10	0121011 - VRYHEID TO LADYSMITH		
	PASS GLENCOE		AND JOIN R34 WITH BECOME R33 CONTINUE WITH SAME ROAD PASS DUNDEE JOIN R602 DIN N11 AND CONTINUE WITH THE SAME ROAD UNTIL REACHING LADYSMITH TAXI RANK,	
12.14	2207J52207EP10	121012 - VRYHEID TO NKANDLA.		
	BLOODRIVER,CO		AND JOIN R34,CONTINUE WITH THE SAME ROAD AND TURN LEFT INTO P54 AT UTHU CONTINUE WITH THE SAME ROAD AND TURN RIGHT INTO FORT LUWIS,CONTINUE	
		EY: SAME AS FORWARD JOURNEY.		
12.15	2207J52207GY10	0121010 - VRYHEID TO NQUTHU.		
		TAXI RANK INTO CHURCH STREET AND JO WITH THE SAME ROAD AND TURN LEFT IN	DIN R34,CONTINUE WITH THE SAME ROAD AND TURN LEFT AT BLOOD RIVER INTO TO NQUTHU TAXI RANK.	
	RETURN JOURN	EY: SAME AS FORWARD JOURNEY.		
	TURN RIGHT INT		THEN TURN LEFT INTO EAST STREET AND JOIN R34 CONTINUE WITH THE SAME ROAD AND INTO EMONDLO AND CONTINUE PASS MONDLO AND TURN LEFT INTO P54 CONTINUE WITH IK.	
	RETURN JOURN	EY SAME AS FORWARD JOURNEY.		
12.16	2207J52207l800191940 - VRYHEID PLAZA TAXI RANK TO LAKE SIDE.			
	WITH THE SAME TURN RIGHT IN	ROAD AND TURN INTO SOUTH STREET, O	RCH STREET CONTINUE WITH THE SAME ROAD TURN LEFT INTO WEST STREET, CONTINUE CONTINUE WITH THE SAME ROAD TURN RIGHT INTO EAST STREET, CONTINUE AND JOIN R34 OND STREET AND COME BACK TO R43 AND TURN RIGHT INTO STRECT CRESCENT VRYHEID PALZA.	
12.17	2207J52207J500047993 - VRYHEID TO SKHWEBEZI			
	THEN TURN RIG	HT INTO SKHWEBEZI TAXI RANK DIRECT A	TURN LEFT INTO R69 CONTINUE WITH THE SAME ROAD THEN TURN RIGHT INTO R618 IND RETURN.	
12.18	2207J52209R300	047990 - VRYHEID PLAZA TO ZUNGWINI		
	TURN LEFT INTO CONDITION:	D D349 TO ZUNGWINI TAXI RANK AND RET		
12.19		SETTING DOWN OF PASSENGERS ONLY F 047989 - BHEKUZULU TO VRYHEID	ERMITTED AT RANKS AND AUTHORISED TAXI STOPS.	
12.19	FROM BHEKUZU THE SAME ROAD	ILU TAXI RANK TO VRYHEID PLAZAFROM B D AND JOIN CHURCH STREET, CONTINUE V INTO SOUTH STREET, CONTINUE WITH TI	BHEKUZULU TAXI RANK INTO R69, TURN RIGHT INTO STRETCH CRESCENT , CONTINUE WITH VITH SAME ROAD AND TURN LEFT INTO WEST STREET, CONTINUE WITH THE SAME ROAD HE SAME ROAD AND TURN RIGHT INTO STRETCH CRESCENT AND TURN LEFT INTO	
12.20		192577 - BHEKUZULU TAXI RANK TO VRYH	EID.	
	AND TURN RIGH	IT INTO VRYHEID PLAZA TAXI RANK DIREC D WEST STREET, CONTINUE WITH THE SA	INTO STRETCH CRESCENT CONTINUE WITH THE SAME ROAD AND JOIN CHURCH STREET, T AND RETURN, TURN RIGHT INTO CHURCH STREET, CONTINUE WITH THE SAME ROAD ME ROAD AND TURN LEFT INTO SOUTH STREET, CONTINUE WITH THE SAME ROAD AND BHEKUZULU TAXI RANK DIRECT AND RETURN.	
12.21	KZN601NS10160 - VRYHEID TO ERMELO			
	PROCEED WITH TURN LEFT TO E	R33 AND TURN LEFT INTO N2, CONTINUE	D, TURN LEFT INTO R69, TURN LEFT INTO P34/4 CONTINUE WITH PAULPIETERSBURGH WITH N2 INTO PIET RETIEF, CONTINUE WITH N2 INTO ERMELO, VOORTREKKER (N2) AND END OF THAT STREET AND TURN RIGHT, THEN TURN LEFT WITH SLUITER STREET, THEN	
12.22		LPIETERSBURG PROCEED WITH R33, TUF	O STRETCH CRESCENT ROAD TURN LEFT INTO R69 LEFT INTO P34/4 CONTINUE WITH THE N LEFT INTO N2 CONTINUE WITH N2 TURN LEFT INTO PIET RITIEF TURN TAXI RANK AND	
12.23	FROM VRYHEID SCHOOL TO DRO		RCH STREET BECOMING R33 AND TURN RIGHT INTO D427 PROCEED UP TO LANDBOU BACK USING D427 TURN RIGHT TO JOIN R33 AND TURN RIGHT INTO D236 PROCEED TO	

## MUNICIPAL NOTICES • MUNISIPALE KENNISGEWINGS

#### **MUNICIPAL NOTICE 2 OF 2020**



# "THE J.E.W.E.L OF THE SOUTH COAST"

MUNICIPAL NOTICE NO: 455 / 2019

#### PUBLIC NOTICE TO ALL PROPERTY OWNERS CALLING FOR INSPECTION OF NEW SUPPLEMENTARY ROLL 3 AND LODGING OF OBJECTIONS

A notice is to be served to each owner under the requirements of Section 49 (1) (c) and Section 78(2) of the Municipal Property Rates Act, 2004 (Act No. 6 of 2004). The purpose of the notice is to advise you of the valuation placed on your property as determined during the Supplementary Roll No 3. Municipal Notice No 455 / 2019 is the official notice advising you of your rights to view the supplementary roll No 3 and the process to follow to submit an objection.

All those Property Owners who have **not** supplied the municipality with their postal address or notified the municipality of their address change, are advised that should they not submit their objections by the closing date of **28 February 2020**, Council will not be held liable. No objections will be accepted after the closing date.

The Supplementary Roll No 3 will be open for inspection from **13 January 2020**. The valuation Roll can be inspected at the Scottburgh Municipal Offices and will also be available on the Umdoni Municipality website <u>www.umdoni.gov.za</u> and libraries.

Should you require assistance with the completion and submission of objection forms please contact the Rates Department, should you wish to complete and submit your objection form without assistance the objection forms are available on the website <u>www.umdoni.gov.za</u>.

The Municipality will furnish each person liable for the payment of rates with a written account in terms of Section 27(1) of the Act. In terms of section 27(2) a person is liable for payment of rates whether or not that person has received a written account in terms of 27(1). If a person has not received a written account, that person must make the necessary enquiries from the municipality.

For enquiries please contact the Rates Section on 039 976 1202.

DR V P TSAKO MUNICIPAL MANAGER

This gazette is also available free online at www.gpwonline.co.za

Printed by and obtainable from the Government Printer, Bosman Street, Private Bag X85, Pretoria, 0001. Contact Centre Tel: 012-748 6200. eMail: info.egazette@gpw.gov.za Publications: Tel: (012) 748 6053, 748 6061, 748 6065