

KwaZulu-Natal Province KwaZulu-Natal Provinsie

ISIFUNDAZWE SAKWAZULU-NATALI

Provincial Gazette • Provinsiale Koerant • Igazethi Yesifundazwe


(Registered at the post office as a newspaper) • (As 'n nuusblad by die poskantoor geregistreer) (Irejistiwee njengephephandaba eposihhovisi)

PIETERMARITZBURG

Vol. 15

14 JANUARY 2021 14 JANUARIE 2021 14 KUMASINGANA 2021 No. 2249

PART **1** OF **2**



IMPORTANT NOTICE OF OFFICE RELOCATION



government printing Department: Government Printing Works REPUBLIC OF SOUTH AFRICA

Private Bag X85, PRETORIA, 0001 149 Bosman Street, PRETORIA Tel: 012 748 6197, Website: www.gpwonline.co.za

URGENT NOTICE TO OUR VALUED CUSTOMERS: PUBLICATIONS OFFICE'S RELOCATION HAS BEEN TEMPORARILY SUSPENDED.

Please be advised that the GPW Publications office will no longer move to 88 Visagie Street as indicated in the previous notices.

The move has been suspended due to the fact that the new building in 88 Visagie Street is not ready for occupation yet.

We will later on issue another notice informing you of the new date of relocation.

We are doing everything possible to ensure that our service to you is not disrupted.

As things stand, we will continue providing you with our normal service from the current location at 196 Paul Kruger Street, Masada building.

Customers who seek further information and or have any questions or concerns are free to contact us through telephone 012 748 6066 or email Ms Maureen Toka at <u>Maureen.Toka@gpw.gov.za</u> or cell phone at 082 859 4910.

Please note that you will still be able to download gazettes free of charge from our website <u>www.gpwonline.co.za</u>.

We apologies for any inconvenience this might have caused.

Issued by GPW Communications

IMPORTANT NOTICE:

THE GOVERNMENT PRINTING WORKS WILL NOT BE HELD RESPONSIBLE FOR ANY ERRORS THAT MIGHT OCCUR DUE TO THE SUBMISSION OF INCOMPLETE / INCORRECT / ILLEGIBLE COPY.

NO FUTURE QUERIES WILL BE HANDLED IN CONNECTION WITH THE ABOVE.

CONTENTS

		Gazette	Page
		No.	No.
	PROVINCIAL NOTICES • PROVINSIALE KENNISGEWINGS		
1	Local Government: Municipal Structures Act (117/1998): By-election in Ward 110 of the eThekwini Municipality	2249	14
1	Wet op Plaaslike Regering: Munisipale Strukture (117/1998): Tussenverkiesing in Wyk 110 van die eThekwini Munisipaliteit	2249	14
1	Road Carrier Permits: KwaZulu-Natal	2249	15



HIGH ALERT: SCAM WARNING!!!

TO ALL SUPPLIERS AND SERVICE PROVIDERS OF THE GOVERNMENT PRINTING WORKS

It has come to the attention of the GOVERNMENT PRINTING WORKS that there are certain unscrupulous companies and individuals who are defrauding unsuspecting businesses disguised as representatives of the Government Printing Works (GPW).

The scam involves the fraudsters using the letterhead of *GPW* to send out fake tender bids to companies and requests to supply equipment and goods.

Although the contact person's name on the letter may be of an existing official, the contact details on the letter are not the same as the *Government Printing Works*'. When searching on the Internet for the address of the company that has sent the fake tender document, the address does not exist.

The banking details are in a private name and not company name. Government will never ask you to deposit any funds for any business transaction. *GPW* has alerted the relevant law enforcement authorities to investigate this scam to protect legitimate businesses as well as the name of the organisation.

Example of e-mails these fraudsters are using:

PROCUREMENT@GPW-GOV.ORG

Should you suspect that you are a victim of a scam, you must urgently contact the police and inform the *GPW*.

GPW has an official email with the domain as @gpw.gov.za

Government e-mails DO NOT have org in their e-mail addresses. All of these fraudsters also use the same or very similar telephone numbers. Although such number with an area code 012 looks like a landline, it is not fixed to any property.

GPW will never send you an e-mail asking you to supply equipment and goods without a purchase/order number. *GPW* does not procure goods for another level of Government. The organisation will not be liable for actions that result in companies or individuals being resultant victims of such a scam.

Government Printing Works gives businesses the opportunity to supply goods and services through RFQ / Tendering process. In order to be eligible to bid to provide goods and services, suppliers must be registered on the National Treasury's Central Supplier Database (CSD). To be registered, they must meet all current legislative requirements (e.g. have a valid tax clearance certificate and be in good standing with the South African Revenue Services - SARS).

The tender process is managed through the Supply Chain Management (SCM) system of the department. SCM is highly regulated to minimise the risk of fraud, and to meet objectives which include value for money, open and effective competition, equitability, accountability, fair dealing, transparency and an ethical approach. Relevant legislation, regulations, policies, guidelines and instructions can be found on the tender's website.

Fake Tenders

National Treasury's CSD has launched the Government Order Scam campaign to combat fraudulent requests for quotes (RFQs). Such fraudulent requests have resulted in innocent companies losing money. We work hard at preventing and fighting fraud, but criminal activity is always a risk.

How tender scams work

There are many types of tender scams. Here are some of the more frequent scenarios:

Fraudsters use what appears to be government department stationery with fictitious logos and contact details to send a fake RFQ to a company to invite it to urgently supply goods. Shortly after the company has submitted its quote, it receives notification that it has won the tender. The company delivers the goods to someone who poses as an official or at a fake site. The Department has no idea of this transaction made in its name. The company is then never paid and suffers a loss.

OR

Fraudsters use what appears to be government department stationery with fictitious logos and contact details to send a fake RFQ to Company A to invite it to urgently supply goods. Typically, the tender specification is so unique that only Company B (a fictitious company created by the fraudster) can supply the goods in question.

Shortly after Company A has submitted its quote it receives notification that it has won the tender. Company A orders the goods and pays a deposit to the fictitious Company B. Once Company B receives the money, it disappears. Company A's money is stolen in the process.

Protect yourself from being scammed

- If you are registered on the supplier databases and you receive a request to tender or quote that seems to be from a government department, contact the department to confirm that the request is legitimate. Do not use the contact details on the tender document as these might be fraudulent.
- Compare tender details with those that appear in the Tender Bulletin, available online at <u>www.gpwonline.co.za</u>
- Make sure you familiarise yourself with how government procures goods and services. Visit the tender website for more information on how to tender.
- If you are uncomfortable about the request received, consider visiting the government department and/or the place of delivery and/or the service provider from whom you will be sourcing the goods.
- In the unlikely event that you are asked for a deposit to make a bid, contact the SCM unit of the department in question to ask whether this is in fact correct.

Any incidents of corruption, fraud, theft and misuse of government property in the *Government Printing Works* can be reported to:

Supply Chain Management: Ms. Anna Marie Du Toit, Tel. (012) 748 6292. Email: <u>Annamarie.DuToit@gpw.gov.za</u>

Marketing and Stakeholder Relations: Ms Bonakele Mbhele, at Tel. (012) 748 6193. Email: Bonakele.Mbhele@gpw.gov.za

Security Services: Mr Daniel Legoabe, at tel. (012) 748 6176. Email: Daniel.Legoabe@gpw.gov.za



LIST OF TARIFF RATES FOR PUBLICATION OF NOTICES

COMMENCEMENT: 1 APRIL 2018

NATIONAL AND PROVINCIAL

Notice sizes for National, Provincial & Tender gazettes 1/4, 2/4, 3/4, 4/4 per page. Notices submitted will be charged at R1008.80 per full page, pro-rated based on the above categories.

Pricing for National, Provincial - Variable Priced Notices					
Notice Type	Page Space	New Price (R)			
Ordinary National, Provincial	1/4 - Quarter Page	252.20			
Ordinary National, Provincial	2/4 - Half Page	504.40			
Ordinary National, Provincial	3/4 - Three Quarter Page	756.60			
Ordinary National, Provincial	4/4 - Full Page	1008.80			

EXTRA-ORDINARY

All Extra-ordinary National and Provincial gazette notices are non-standard notices and attract a variable price based on the number of pages submitted.

The pricing structure for National and Provincial notices which are submitted as **Extra ordinary submissions** will be charged at R3026.32 per page.

The **Government Printing Works** (**GPW**) has established rules for submitting notices in line with its electronic notice processing system, which requires the use of electronic *Adobe* Forms. Please ensure that you adhere to these guidelines when completing and submitting your notice submission.

CLOSING TIMES FOR ACCEPTANCE OF NOTICES

- 1. The *Government Gazette* and *Government Tender Bulletin* are weekly publications that are published on Fridays and the closing time for the acceptance of notices is strictly applied according to the scheduled time for each gazette.
- 2. Please refer to the Submission Notice Deadline schedule in the table below. This schedule is also published online on the Government Printing works website <u>www.gpwonline.co.za</u>

All re-submissions will be subject to the standard cut-off times. All notices received after the closing time will be rejected.

Government Gazette Type	Publication Frequency	Publication Date	Submission Deadline	Cancellations Deadline
National Gazette	Weekly	Friday	Friday 15h00 for next Friday	Tuesday, 15h00 - 3 working days prior to publication
Regulation Gazette	Weekly	Friday	Friday 15h00 for next Friday	Tuesday, 15h00 - 3 working days prior to publication
Petrol Price Gazette	Monthly	Tuesday before 1st Wednesday of the month	One day before publication	1 working day prior to publication
Road Carrier Permits	Weekly	Friday	Thursday 15h00 for next Friday	3 working days prior to publication
Unclaimed Monies (Justice, Labour or Lawyers)	January / September 2 per year	Last Friday	One week before publication	3 working days prior to publication
Parliament (Acts, White Paper, Green Paper)	As required	Any day of the week	None	3 working days prior to publication
Manuals	Bi- Monthly	2nd and last Thursday of the month	One week before publication	3 working days prior to publication
State of Budget (National Treasury)	Monthly	30th or last Friday of the month	One week before publication	3 working days prior to publication
Extraordinary Gazettes	As required	Any day of the week	Before 10h00 on publication date	Before 10h00 on publication date
Legal Gazettes A, B and C	Weekly	Friday	One week before publication	Tuesday, 15h00 - 3 working days prior to publication
Tender Bulletin	Weekly	Friday	Friday 15h00 for next Friday	Tuesday, 15h00 - 3 working days prior to publication
Gauteng	Weekly	Wednesday	Two weeks before publication	3 days after submission deadline
Eastern Cape	Weekly	Monday	One week before publication	3 working days prior to publication
Northern Cape	Weekly	Monday	One week before publication	3 working days prior to publication
North West	Weekly	Tuesday	One week before publication	3 working days prior to publication
KwaZulu-Natal	Weekly	Thursday	One week before publication	3 working days prior to publication
Limpopo	Weekly	Friday	One week before publication	3 working days prior to publication
Mpumalanga	Weekly	Friday	One week before publication	3 working days prior to publication

Government Gazette Type	Publication Frequency	Publication Date	Submission Deadline	Cancellations Deadline
Gauteng Liquor License Gazette	Monthly	Wednesday before the First Friday of the month	Two weeks before publication	3 working days after submission deadline
Northern Cape Liquor License Gazette	Monthly	First Friday of the month	Two weeks before publication	3 working days after submission deadline
National Liquor License Gazette	Monthly	First Friday of the month	Two weeks before publication	3 working days after submission deadline
Mpumalanga Liquor License Gazette	Bi-Monthly	Second & Fourth Friday	One week before publication	3 working days prior to publication

EXTRAORDINARY GAZETTES

3. *Extraordinary Gazettes* can have only one publication date. If multiple publications of an *Extraordinary Gazette* are required, a separate Z95/Z95Prov *Adobe* Forms for each publication date must be submitted.

NOTICE SUBMISSION PROCESS

- 4. Download the latest *Adobe* form, for the relevant notice to be placed, from the **Government Printing Works** website <u>www.gpwonline.co.za</u>.
- 5. The *Adobe* form needs to be completed electronically using *Adobe Acrobat / Acrobat Reader*. Only electronically completed *Adobe* forms will be accepted. No printed, handwritten and/or scanned *Adobe* forms will be accepted.
- 6. The completed electronic *Adobe* form has to be submitted via email to <u>submit.egazette@gpw.gov.za</u>. The form needs to be submitted in its original electronic *Adobe* format to enable the system to extract the completed information from the form for placement in the publication.
- 7. Every notice submitted **must** be accompanied by an official **GPW** quotation. This must be obtained from the *eGazette* Contact Centre.
- 8. Each notice submission should be sent as a single email. The email **must** contain **all documentation relating to a particular notice submission**.
 - 8.1. Each of the following documents must be attached to the email as a separate attachment:
 - 8.1.1. An electronically completed *Adobe* form, specific to the type of notice that is to be placed.
 - 8.1.1.1. For National *Government Gazette* or *Provincial Gazette* notices, the notices must be accompanied by an electronic Z95 or Z95Prov *Adobe* form
 - 8.1.1.2. The notice content (body copy) **MUST** be a separate attachment.
 - 8.1.2. A copy of the official **Government Printing Works** quotation you received for your notice. (*Please see Quotation section below for further details*)
 - 8.1.3. A valid and legible Proof of Payment / Purchase Order: **Government Printing Works** account customer must include a copy of their Purchase Order. **Non-Government Printing Works** account customer needs to submit the proof of payment for the notice
 - 8.1.4. Where separate notice content is applicable (Z95, Z95 Prov and TForm 3, it should **also** be attached as a separate attachment. (*Please see the Copy Section below, for the specifications*).
 - 8.1.5. Any additional notice information if applicable.

- 9. The electronic *Adobe* form will be taken as the primary source for the notice information to be published. Instructions that are on the email body or covering letter that contradicts the notice form content will not be considered. The information submitted on the electronic *Adobe* form will be published as-is.
- 10. To avoid duplicated publication of the same notice and double billing, Please submit your notice ONLY ONCE.
- 11. Notices brought to **GPW** by "walk-in" customers on electronic media can only be submitted in *Adobe* electronic form format. All "walk-in" customers with notices that are not on electronic *Adobe* forms will be routed to the Contact Centre where they will be assisted to complete the forms in the required format.
- 12. Should a customer submit a bulk submission of hard copy notices delivered by a messenger on behalf of any organisation e.g. newspaper publisher, the messenger will be referred back to the sender as the submission does not adhere to the submission rules.

QUOTATIONS

- 13. Quotations are valid until the next tariff change.
 - 13.1. Take note: GPW's annual tariff increase takes place on 1 April therefore any quotations issued, accepted and submitted for publication up to 31 March will keep the old tariff. For notices to be published from 1 April, a quotation must be obtained from GPW with the new tariffs. Where a tariff increase is implemented during the year, GPW endeavours to provide customers with 30 days' notice of such changes.
- 14. Each quotation has a unique number.
- 15. Form Content notices must be emailed to the *eGazette* Contact Centre for a quotation.
 - 15.1. The *Adobe* form supplied is uploaded by the Contact Centre Agent and the system automatically calculates the cost of your notice based on the layout/format of the content supplied.
 - 15.2. It is critical that these *Adobe* Forms are completed correctly and adhere to the guidelines as stipulated by **GPW**.

16. APPLICABLE ONLY TO GPW ACCOUNT HOLDERS:

- 16.1. GPW Account Customers must provide a valid GPW account number to obtain a quotation.
- 16.2. Accounts for **GPW** account customers **must** be active with sufficient credit to transact with **GPW** to submit notices.
 - 16.2.1. If you are unsure about or need to resolve the status of your account, please contact the GPW Finance Department prior to submitting your notices. (If the account status is not resolved prior to submission of your notice, the notice will be failed during the process).

17. APPLICABLE ONLY TO CASH CUSTOMERS:

- 17.1. Cash customers doing **bulk payments** must use a **single email address** in order to use the **same proof of payment** for submitting multiple notices.
- 18. The responsibility lies with you, the customer, to ensure that the payment made for your notice(s) to be published is sufficient to cover the cost of the notice(s).
- 19. Each quotation will be associated with one proof of payment / purchase order / cash receipt.
 - 19.1. This means that the quotation number can only be used once to make a payment.

COPY (SEPARATE NOTICE CONTENT DOCUMENT)

- 20. Where the copy is part of a separate attachment document for Z95, Z95Prov and TForm03
 - 20.1. Copy of notices must be supplied in a separate document and may not constitute part of any covering letter, purchase order, proof of payment or other attached documents.

The content document should contain only one notice. (You may include the different translations of the same notice in the same document).

20.2. The notice should be set on an A4 page, with margins and fonts set as follows:

Page size = A4 Portrait with page margins: Top = 40mm, LH/RH = 16mm, Bottom = 40mm; Use font size: Arial or Helvetica 10pt with 11pt line spacing;

Page size = A4 Landscape with page margins: Top = 16mm, LH/RH = 40mm, Bottom = 16mm; Use font size: Arial or Helvetica 10pt with 11pt line spacing;

CANCELLATIONS

- 21. Cancellation of notice submissions are accepted by GPW according to the deadlines stated in the table above in point 2. Non-compliance to these deadlines will result in your request being failed. Please pay special attention to the different deadlines for each gazette. Please note that any notices cancelled after the cancellation deadline will be published and charged at full cost.
- 22. Requests for cancellation must be sent by the original sender of the notice and must accompanied by the relevant notice reference number (N-) in the email body.

AMENDMENTS TO NOTICES

23. With effect from 01 October 2015, **GPW** will not longer accept amendments to notices. The cancellation process will need to be followed according to the deadline and a new notice submitted thereafter for the next available publication date.

REJECTIONS

- 24. All notices not meeting the submission rules will be rejected to the customer to be corrected and resubmitted. Assistance will be available through the Contact Centre should help be required when completing the forms. (012-748 6200 or email info.egazette@gpw.gov.za). Reasons for rejections include the following:
 - 24.1. Incorrectly completed forms and notices submitted in the wrong format, will be rejected.
 - 24.2. Any notice submissions not on the correct Adobe electronic form, will be rejected.
 - 24.3. Any notice submissions not accompanied by the proof of payment / purchase order will be rejected and the notice will not be processed.
 - 24.4. Any submissions or re-submissions that miss the submission cut-off times will be rejected to the customer. The Notice needs to be re-submitted with a new publication date.

APPROVAL OF NOTICES

- 25. Any notices other than legal notices are subject to the approval of the Government Printer, who may refuse acceptance or further publication of any notice.
- 26. No amendments will be accepted in respect to separate notice content that was sent with a Z95 or Z95Prov notice submissions. The copy of notice in layout format (previously known as proof-out) is only provided where requested, for Advertiser to see the notice in final Gazette layout. Should they find that the information submitted was incorrect, they should request for a notice cancellation and resubmit the corrected notice, subject to standard submission deadlines. The cancellation is also subject to the stages in the publishing process, i.e. If cancellation is received when production (printing process) has commenced, then the notice cannot be cancelled.

GOVERNMENT PRINTER INDEMNIFIED AGAINST LIABILITY

- 27. The Government Printer will assume no liability in respect of-
 - 27.1. any delay in the publication of a notice or publication of such notice on any date other than that stipulated by the advertiser;
 - 27.2. erroneous classification of a notice, or the placement of such notice in any section or under any heading other than the section or heading stipulated by the advertiser;
 - 27.3. any editing, revision, omission, typographical errors or errors resulting from faint or indistinct copy.

LIABILITY OF ADVERTISER

28. Advertisers will be held liable for any compensation and costs arising from any action which may be instituted against the Government Printer in consequence of the publication of any notice.

CUSTOMER INQUIRIES

Many of our customers request immediate feedback/confirmation of notice placement in the gazette from our Contact Centre once they have submitted their notice – While **GPW** deems it one of their highest priorities and responsibilities to provide customers with this requested feedback and the best service at all times, we are only able to do so once we have started processing your notice submission.

GPW has a 2-working day turnaround time for processing notices received according to the business rules and deadline submissions.

Please keep this in mind when making inquiries about your notice submission at the Contact Centre.

- 29. Requests for information, quotations and inquiries must be sent to the Contact Centre ONLY.
- 30. Requests for Quotations (RFQs) should be received by the Contact Centre at least **2 working days** before the submission deadline for that specific publication.

PAYMENT OF COST

- 31. The Request for Quotation for placement of the notice should be sent to the Gazette Contact Centre as indicated above, prior to submission of notice for advertising.
- 32. Payment should then be made, or Purchase Order prepared based on the received quotation, prior to the submission of the notice for advertising as these documents i.e. proof of payment or Purchase order will be required as part of the notice submission, as indicated earlier.
- 33. Every proof of payment must have a valid **GPW** quotation number as a reference on the proof of payment document.
- 34. Where there is any doubt about the cost of publication of a notice, and in the case of copy, an enquiry, accompanied by the relevant copy, should be addressed to the Gazette Contact Centre, **Government Printing Works**, Private Bag X85, Pretoria, 0001 email: <u>info.egazette@gpw.gov.za</u> before publication.
- 35. Overpayment resulting from miscalculation on the part of the advertiser of the cost of publication of a notice will not be refunded, unless the advertiser furnishes adequate reasons why such miscalculation occurred. In the event of underpayments, the difference will be recovered from the advertiser, and future notice(s) will not be published until such time as the full cost of such publication has been duly paid in cash or electronic funds transfer into the **Government Printing Works** banking account.
- 36. In the event of a notice being cancelled, a refund will be made only if no cost regarding the placing of the notice has been incurred by the **Government Printing Works**.
- 37. The **Government Printing Works** reserves the right to levy an additional charge in cases where notices, the cost of which has been calculated in accordance with the List of Fixed Tariff Rates, are subsequently found to be excessively lengthy or to contain overmuch or complicated tabulation.

PROOF OF PUBLICATION

- 38. Copies of any of the *Government Gazette* or *Provincial Gazette* can be downloaded from the **Government Printing Works** website <u>www.gpwonline.co.za</u> free of charge, should a proof of publication be required.
- 39. Printed copies may be ordered from the Publications department at the ruling price. The **Government Printing Works** will assume no liability for any failure to post or for any delay in despatching of such *Government Gazette*(s)

GOVERNMENT PRINTING WORKS CONTACT INFORMATION

Physical Address:	Postal Address:	GPW Banking Details:	
Government Printing Works	Private Bag X85	Bank: ABSA Bosman Street	
149 Bosman Street	Pretoria	Account No.: 405 7114 016	
Pretoria	0001	Branch Code: 632-005	
For Gazette and Notice submiss	For Gazette and Notice submissions: Gazette Submissions:		
For queries and quotations, con	tact: Gazette Contact Centre:	E-mail: info.egazette@gpw.gov.za	
		Tel: 012-748 6200	
Contact person for subscribers:	Mrs M. Toka:	E-mail: subscriptions@gpw.gov.za	
		Tel: 012-748-6066 / 6060 / 6058	
		Fax: 012-323-9574	

PROVINCIAL NOTICES • PROVINSIALE KENNISGEWINGS

PROVINCIAL NOTICE 1 OF 2021

DEPARTMENT OF CO-OPERATIVE GOVERNANCE AND TRADITIONAL AFFAIRS

NOTICE IN TERMS OF SECTION 25(4) OF THE LOCAL GOVERNMENT: MUNICIPAL STRUCTURES ACT, 1998: BY-ELECTION IN WARD 110 OF THE ETHEKWINI MUNICIPALITY

I, Sipho Emmanuel Hlomuka, Member of the KwaZulu-Natal Executive Council responsible for Local Government and Traditional Affairs, and after consultation with the Electoral Commission, hereby give notice under powers vested in me by section 25(4) of the Local Government: Municipal Structures Act, 1998 (Act No. 117 of 1998), that I have called a by-election in Ward 110 of the eThekwini Municipality as a result of the vacancy that has occurred in the said Ward, and that I have set 17 February 2021 as the date for the said by-election.

Given under my hand at Pietermaritzburg on this 6th day of December Two thousand and Twenty

MR S.E. HLOMUKA, MPL

Member of the Executive Council of the Province of KwaZulu-Natal responsible for local government

PROVINSIALE KENNISGEWING 1 VAN 2021

DEPARTEMENT VAN SAMEWERKENDE REGERING EN TRADISIONELE SAKE

KENNISGEWING INGEVOLGE ARTIKEL 25(4) VAN DIE WET OP PLAASLIKE REGERING: MUNISIPALE STRUKTURE, 1998: TUSSENVERKIESING IN WYK 110 VAN DIE ETHEKWINI MUNISIPALITEIT

Ek, Sipho Emmanuel Hlomuka, Lid van die Uitvoerende Raad van KwaZulu-Natal verantwoordelik vir Plaaslike Regering en Tradisionele Sake, na oorlegpleging met die Verkiesingskommissie, gee hiermee kragtens die bevoegdheid aan my verleen deur artikel 25(4) van die Wet op Plaaslike Regering: Munisipale Strukture, 1998 (Wet No. 117 van 1998), kennis dat ek 'n tussenverkiesing geroep het in Wyk 110 van die eThekwini Munisipaliteit na aanleiding van die vakature wat in die vermelde wyk ontstaan het, en dat ek 17 Februarie 2021 as die datum vir die vermelde tussenverkiesing vasgestel het.

Gegee onder my Hand te Pietermaritzburg op hierdie 6de dag van Desember, Tweeduisend-en-twintig.

MNR S.E. HLOMUKA, LUR

Lid van die Uitvoerende Raad van die Provinsie van KwaZulu-Natal verantwoordelik vir Plaaslike Regering

UMNYANGO WEZOKUBUSA NGOKUBAMBISANA NEZOMDABU

ISAZISO NGOKWESIGABA 25(4) SOMTHETHO WEZINHLAKA ZOMASIPALA WOHULUMENI BASEKHAYA, 1998: UKHETHO LOKUCHIBIYELA KUWADI 110 KUMASIPALA WASETHEKWINI

Mina, Sipho Emmanuel Hlomuka, iLungu loMkhandlu oPhethe KwaZulu-Natali elibhekele ezoHulumeni baseKhaya nezoMdabu, ngemuva kokubonisana neKhomishana yoKhetho, ngalokhu ngikhipha isaziso ngokwamandla engiwanikezwe yisigaba 25(4) soMthetho weziNhlaka zoMasipala woHulumeni baseKhaya, 1998 (uMthetho No. 117 ka 1998), sokuthi kuzoba nokhetho lokuchibiyela kuWadi 110 kuMasipala waseThekwini ngenxa yokuvela kwesikhala kule Wadi, futhi nginquma umhla zi-17 kuNhlolanja 2021 njengosuku okuyobanjwa ngalo lolu khetho lokuchibiyela.

Sikhishwe ngaphansi kweSandla sami eMgungundlovu ngalolu suku lomhla zi-6 kuZibandlela, oNyakeni weziNkulungwane eziMbili namaShumi amaBili.

MNU. S.E. HLOMUKA

iLungu loMkhandlu oPhethe esiFundazweni saKwaZulu-Natali elibhekele ezoHulumeni baseKhaya

	transport Department: Transport Province of KwaZulu-Natal		GAZETTE LGKZNG18-2020-DEC REGION: ALL
1) Application Nu	mber: APP0121931	2)	Gazette Number: LGKZNG18-2020-DEC
 Applicant: □ TG ID NO. 2012/192 Association: NG 		4)	Applicant Address: UNIT 1 INDI PARK 20 AVENUE EAST PROSPECTON 4133
5) Existing Licence ID NO. 5709105	e Holder: GV AND TV PILLAY 157086	6)	Existing Licence Holder Address: PRIVATE BAGX05 OVERPORT 4067
7) Type of applica	tion: NORMAL TRANSFER AND CONVERSION	8)	Operating Licence Number: 1289642
9) Vehicle Type: B	BUS	10)	1 X 36+ (SEATED) + 0 (STANDING)
11) Region: DURBA	N WEST		
ROUTE FIFTY-S CONVEYANCE (FROM DURBAN TERMINAL POIN INNER: VICTOF OUTER: JUNCT OUTWARDS: ALONG VICTOR BEREA ROAD T AVENUE TO ITS ROAD, ALONG VICTOR JUNCTION WITF JUNCTION WITF ROAD 601 ALON ALTERNATIVEL ALONG THE SLI MWARDS: FROM THE SLIPWAY, J DESCRIBED AS THIS AUTHORIT AND THAT ON T COMMUNAL TIM BETWWEN THE ROUTE FIFTY-S DURBAN TO CH 1. TERMINAL PC A. INNER: VICT B. OUTER: FROM VICTORI, WITH SMITH ST ITS JUNCTION WITF JUNCTION WITF JUNCTION WITF JUNCTION WITF JUNCTION WITF JUNCTION WITF JUNCTION WITF JUNCTION WITF JUNCTION WITF INWARDS: VIA THE ABOVE THIS AUTHORIT HAS BEEN REA THAT THE SER	DF PASSENGERS AND THEIR PERSONAL EFFECTS: TO CHATSWORTH INDIAN TOWNSHIP UNIT 6 AND RETUR ITS: 30 STREET BUS RANK TON OF ROADS 336 AND 601 41 A STREET TO ITS JUNCTION WITH WARWICK AVENUE, AI O ITS JUNCTION WITH GALE STREET, ALONG GALE STREE 5 JUNCTION WITH SMITH STREET, ACROSS SMITH STREET JUNCTION WITH SMITH STREET, ACROSS SMITH STREET 10 SUUT COAST ROAD, ALONG SOUTH COAST ROAD TO I 4 HIGGINSON HIGHWAY, ALONG HIGGINSON HIGHWAY TO 4 HIGGINSON HIGHWAY, ALONG HIGGINSON HIGHWAY TO 50 TO ITS JUNCTION WITH ROAD 601 ALONG ROAD 60 1 HIGGINSON HIGHWAY, ALONG HIGGINSON HIGHWAY TO 50 TO ITS JUNCTION WITH ROAD 601 ALONG ROAD 60 1 HIGGINSON HIGHWAY, ALONG HIGGINSON HIGHWAY TO 50 TO ITS JUNCTION WITH ROAD 601 ALONG ROAD 60 51 TO ITS JUNCTION WITH ROAD 601 ALONG ROAD 60 52 TO ITS JUNCTION WITH ROAD 602 ALONG ROAD 602 TO ALONG SLIPWAY TO ITS JUNCTION WITH HIGGINSON HIGH 51 S SUBJECT TO THE RESTRICTION THAT ON TRIPS TO 0 51 RIPS FROM CHATSWORTH NO PASSENGERS BE PICKED 16 TABLE – POSITIONS TO BE ROTATED ON A WEEKLY BA 18 SUBJECT TO THE RESTRICTION THAT ON TRIPS TO 0 51 RIPS FROM CHATSWORTH NO PASSENGERS BE PICKED 16 TABLE – POSITIONS TO BE ROTATED ON A WEEKLY BA 18 SUBJECT TO THE RESTRICTION THAT ON TRIPS TO 0 51 RIPS FROM CHATSWORTH NO PASSENGERS BE PICKED 16 TABLE – POSITIONS TO BE ROTATED ON A WEEKLY BA 18 SOPERATORS CONCERNED. 18 VO 18 STREET BUS RANK 19 CORNER OF ROAD 742 AND ROAD 701 A STREET BUS RANK ALONG VICTORI STREET TO ITS JUNCTION 19 NOTH SARNIA ROAD ALONG SARNIA ROAD TO ITS JUNCTION 19 NOTH SARNIA ROAD ALONG SARNIA ROAD TO ITS JUNCTION 19 NOTH COAST ROAD – ALONG SOUTH COAST ROAD TO 19 ROAD 601 ALONG ROAD 601 TO ITS JUNCTION WITH RO. 19 ROAD 601 ALONG ROAD 601 TO ITS JUNCTION WITH RO. 19 ROUTES.	IN. LONG WAF ET TO ITS TINTO SYDE DIG SARNI ITS JUNCTION WIT DITS JUNCTION WIT PWAY ALO O ITS JUNC HWAY AND CHATSWOI UP ALONG ALLOT. RAI NCTION WIT (DNEY ROA ON WITH E D ITS JUNCT AD 701 THE DM DURBAR STO BE ROA	WICK AVENUE TO ITS JUNCTION WITH BEREA ROAD, ALONG JUNCTION WITH UMBILO ROAD, ALTERNATIVELY ALONG WARWCIK INEY ROAD, ALONG SYDNEY ROAD TO ITS JUNCTION WITH UMBILO A ROAD TO ITS JUNCTION WITH EDWIN SWALES V C DRIVE TO ITS ON WITH GRIMSBY ROAD, ALONG GRIMSBY ROAD TO ITS TION WITH SLIPWAY ALONG SLIPWAY TO ITS JUNCTION WITH ITH ROAD 336 ALONG ROAD 336 TO THE TERMINUS. TERMINUS. NG SLIPWAY TO ITS JUNCTION WITH THE HIGGINSON HIGHWAY. STION WITH ROAD 601, ALONG ROAD 601 TO ITS JUNCTION WITH THENCE TO INNER TERMINAL VIA OUTWARDS ROUTES RTH NO PASSENGERS BE SET DOWN ALONG SOUTH COAST ROAD I SOUTH COAST ROAD – THAT THE SERVICES ARE TO BE PER VK MANGERS TO BE APPOINTED ON MUTUAL AGREEMENT TO WITH GRIMSBY ROAD ALONG EDWIN SWALES V C DRIVE TO ITS TION WITH HE SLIPWAY THE ALONG THE SLIPWAY TO ITS TION WITH HE SLIPWAY TO ITS ALONG EDWIN SWALES V C DRIVE TO ITS TION WITH HE SLIPWAY TO ITS ALONG EDWIN SWALES V C DRIVE TO ITS TION WITH THE SLIPWAY THEN ALONG THE SLIPWAY TO ITS TION WITH THE SLIPWAY THEN ALONG THE SLIPWAY TO ITS TION WITH THE SLIPWAY THEN ALONG HILS SLIPWAY TO ITS ENCE ROAD 701 TO OUTER TERMINAL.

		transport Department:		GAZETTE	
Z		Transport Province of KwaZulu-Natal		REGION: ALL	
1)	Application Nun	nber: APP0125378	2)	Gazette Number: LGKZNG18-2020-DEC	
3)	Applicant: SC M ID NO. 82120255 Association: ST		4)	Applicant Address: 3069 MVEMVE ROAD WELBEDACHT WEST CHATSWORTH 4092	
5)	Existing Licence ID NO. 73082154	e Holder: MS PUNGULA 479080	6)	Existing Licence Holder Address: 1689 WILBEDACTH WEST CHATSWORTH, DURBAN KWA ZULU NATAL	
7)	Type of applicat	tion: NORMAL TRANSFER	8)	3612 Operating Licence Number: LGKZN1503002106	
7) 9)	Vehicle Type: M		o) 10)	1 X 15 (SEATED) + 0 (STANDING)	
9) 11)	Region: DURBA		10)	TX 13 (GEATED) + 0 (STANDING)	
12.1	- <u>-</u>	0051171 - ST WENDOLINS TO PINETOWN			
	FROM APPROVE HOSPITAL ROAL LEFT INTO M1 (F RIGHT INTO ALE	ED TAXI RANK IN ST WENDOLINS TURN RIGHT INTO M1 (RIC D, LEFT INTO MARIANHILL HOSPITAL TAXI RANK AND BACK RICHMOND ROAD) TURN LEFT INTO WESTMEAD ROAD, TU	INTO HC	ROAD) TURN LEFT INTO ABBOT FRANCIS ROAD, TURN RIGHT INTO ISPITAL ROAD, TURN LEFT INTO ABBOT FRANCIS ROAD, TURN INTO CIRCUIT ROAD, TURN RIGHT INTO CLARK ROAD, TURN GOLD MAIN ROAD, TURN RIGHT INTO ANDERSON ROAD STRAIGHT	
	ROAD), TURN LE HOSPITAL ROAD INTO CIRCUIT R	EFT INTO ABBOT FRANCIS ROAD, TURN RIGHT INTO HOSPI D, TURN LEFT INTO ABBOT FRANCIS ROAD, TURN LEFT INT OAD, TURN RIGHT INTO CLARK ROAD, TURN RIGHT INTO A RN RIGHT INTO ANDERSON ROAD STRAIGHT INTO ANDERS	TAL RÓA O M1 (RI LEXAND	URN RIGHT INTO INTAKE ROAD, TURN LEFT INTO M1 (RICHMOND D, LEFT INTO MARIANHILL HOSPITAL TAXI RANK AND BACK INTO CHMOND ROAD) TURN LEFT INTO WESTMEAD ROAD, TURN RIGHT ER ROAD, TURN LEFT INTO M1 (RICHMOND ROAD) BECOMING OLD RANK AND BACK TO KLAARWATER TAXI RANK AND ST	
	FROM ST WENDOLINS TAXI RANK INTO KLAARWATER ROAD, RIGHT INTO DERMAT ROAD TO LUGANDA, TURN LEFT INTO INTAKE ROAD, TURN LEFT INTO M1 (RICHMOND ROAD), TURN LEFT INTO ABBOT FRANCIS ROAD, TURN RIGHT INTO HOSPITAL ROAD, LEFT INTO MARIANHILL HOSPITAL TAXI RANK AND BACK INTO HOSPITAL ROAD, TURN LEFT INTO ABBOT FRANCIS ROAD, TURN LEFT INTO M1 (RICHMOND ROAD) TURN LEFT INTO WESTMEAD ROAD, TURN RIGHT INTO CIRCUIT ROAD, TURN RIGHT INTO CLARK ROAD, TURN RIGHT INTO ALEXANDER ROAD, TURN LEFT INTO M1 (RICHMOND ROAD) BECOMING OLD MAIN ROAD, TURN RIGHT INTO ANDERSON ROAD STRAIGHT INTO ANDERSON TAXI RANK AND BACK INTO LUGAND TAXI RANK KLAARWATER TAXI RANK AND ST WENDOLINS TAXI RANK.				
	TURN LEFT INTO HOSPITAL TAXI INTO WESTMEA	O M1 (RICHMOND ROAD) TURN LEFT INTO ABBOT FRANCIS RANK AND BACK INTO HOSPITAL ROAD, TURN LEFT INTO A	ROAD, T ABBOT FI	RN RIGHT TO THORNTREE AVENUE JOINING SAVANNA DRIVE, URN RIGHT INTO HOSPITAL ROAD, LEFT INTO MARIANHILL BANCIS ROAD, TURN LEFT INTO M1 (RICHMOND ROAD) TURN LEFT IX ROAD, TURN RIGHT INTO ALEXANDER ROAD, TURN LEFT INTO	
12.2	2206R621004R0	0048151 - ST WENDOLINS - DURBAN VIA JACOBS			
	TURN RIGHT IN QUALITY STREE	TO M1 (HIGGINSON HIGHWAY), TURN LEFT INTO SOUTH CO	DAST ROA	RN RIGHT INTO THORNTREE AVENUE JOINING SAVANNA DRIVE, AD (R102) TURN LEFT INTO BARRIER LANE, TURN LEFT INTO GHT INTO M4 PROCEED TO DURBAN, TURN LEFT INTO SMITH UE AND RETURN TO ST WENDOLINS TAXI RANK.	
12.3	2206R62209WC0	00048152 - ST WENDOLINS TO ISIPINGO			
	TURN RIGHT IN		DAST RO	RN RIGHT INTO THORNTREE AVENUE JOINING SAVANNA DRIVE, AD (R102) TURN LEFT INTO PRINCE MCWAYIZENI DRIVE, LEFT INTO WELBEDATCH WEST AND ST WENDOLINS TAXI RANK.	
12.4	2206R621004R0	0048150 - ST WENDOLINS TO DURBAN			
				OND ROAD) TURN RIGHT INTO N3 TURN LEFT INTO OLD DUCHT LISH MARKET, RIGHT INTO WARWICK AVENUE RANK NO.107 AND	
	TURN LEFT INTO STREET, TURN	O OLD DUTCH ROAD, JOINING ALICE STREET TURN RIGHT	INTO SOI SERVICE	R, TURN LEFT INTO M1 (RICHMOND ROAD) TURN RIGHT INTO N3 DIERS WAY, RIGHT INTO PINE STREET, TURN RIGHT INTO RUSSEL E ROAD TO ENGLISH MARKET, RIGHT INTO WARWICK AVENUE	
	RIGHT INTO N3,		D, RIGHT	TO LUGANDA, TURN LEFT INTO INTAKE ROAD, TURN LEFT M1 TURN SERVICE ROAD BEHIND ENGLISH MARKET, TURN LEFT INTO ' WENDOLINS TAXI RANK.	
	SAVANNA DRIVE	E, TURN RIGHT INTO M1, TURN LEFT INTO HANS DETTMAN TO STAPLETON ROAD, TURN RIGHT M13, TURN LEFT INTO BEHIND ENGLISH MARKET, RIGHT INTO WARWICK AVENUE	HIGHWA N3, TURN	TO LUGANDA TURN RIGHT INTO THORNTREE AVENUE JOINING Y (M34) INTO LIMPUS ROAD, LEFT INTO (M5) UNDERWOOD ROAD, I LEFT INTO OLD DUTCH ROAD, RIGHT MARKET ROAD, RIGHT INK NO.107 AND BACK TO WELBEDATCH WEST AND ST	

*		transport			CAZETTE
23		transport Department:			GAZETTE
2		Transport			LGKZNG18-2020-DEC
	SAUR SAUR	Province of KwaZulu-Natal			REGION: ALL
1)	Application Nur	nber: APP0125684	2)		Gazette Number: LGKZNG18-2020-DEC
3)	Applicant: MP S		4)		
	ID NO. 65043053 Association: IN	ANDA TAXI OWNERS ASSOCIATION			15 CHARLES SLATER AVENUE MAIDSTONE VILLAGE TONGAAT 4400
5)	Existing Licenc ID NO. NOT APP	e Holder: NOT APPLICABLE PLICABLE	6)		Existing Licence Holder Address: NOT APPLICABLE
7)	Type of applica	tion: NEW OPERATING LICENCE	8)		Operating Licence Number: NOTAVAILABLE
9)	Vehicle Type: M		10)		1 X 15 (SEATED) + 0 (STANDING)
11)	Region: GREAT				
12.1		0049231 - RETURN ROUTES: DURBAN TO INAN			
		IU HIGHWAY (M25), INTO MR93 AND PROCEED			REET, INTO UMGENI ROAD (R102) INTO NORTH COAST ROAD, XI RANK AND TO ANY OF THE STARTING POINTS MENTIONED IN
	OR				
					ROAD INTO THE N3, ALONG THE N3 (WEST BOUND), INTO THE N2, EED AS IN (1.4.) ABOVE IN REVERSE TO THE STARTING POINT.
12.2	2206LS2206OA0	0049232 - FROM CENTENARY ROAD TAXI RANK	Κ.		
					INTO UMGENI ROAD, INTO NORTH COAST ROAD, INTO KWAMASHU THE STARTING POINTS MENTIONED ON THE FORWARD JOURNEY
	OR				
					, INTO CANONGATE ROAD, INTO THE N3 ALONG THE N3 (WEST NG THE M25 AND PROCEED A IN (1.5) ABOVE IN REVERSE TO THE
12.3	FROM ANY OF 1	0049239 - CENTENARY TO SOLDIERS WAY FHE ABOVE STARTING POINTS TO DURBAN:VIA O NORTH COAST ROAD, INTO UMGENI ROAD A			D:INTO MR93,ALONG THE MR93, INTO KWAMASUH HIGHWAY (M25) R (1.4)OR(1.5).
12.4	2206OA21004R0	00049208 - 1. MTSEBHENI TO DURBAN VIA EKUK	KHANYENI.		
	ALONG M27 ANI ALONG M25, RIC	BHENI TAXI RANK(DESPATCHING POINT)ONM2: D PROCEED INTO EKUKHANYENI, RETURN ALC GHT INTO N2, ALONG THE N2, TURNING LEFT A	ONG M27, TURNING AT THE OFF-RAMP T	LE O I	AROUND THA CIRCLE, PROCEED AND TURNING RIGHT INTO M27, FT INTO MR93, ALONG MR93, INTO KWAMASHU HIGHWAY(M25), W21(INANDA ROAD), LEFT INTO INANDA ROAD, INTO SEA COW E AS PER(1.4) OR (1.5)BELOW, PICKING UP AND DROPPING OFF EN
12.5	2206OA21004R0	00049210 - NYONI THWELENYE TO DURBAN			
	PROCEED ALON KWAMASHU HIC	NG ALONG ROAD TO NYONI THWELENYE, AND GHWAY(M25), ALONG M25, RIGHT INTO THE N2,	RETURN TO M27, A , LEFT INTO INANDA	LO A R	IGHT INTO M27, ALONG M27, PASSING HLOLOHOLO AND NG M27, LEFT INTO MR93, ALONG MR93, INTO MR936, INTO OAD(M21) OFF-RAMP, LEFT INTO INANDA ROAD, ALONG INANDA I ROAD AND CONTINUE AS PER (1.4) OR (1.5) BELOW.
12.6	2206OA21004R0	00049213 - EMSTHEBHENI TO DURBAN VIA EMA	CHOBENI (INANDA)	/ 0	GWALA'S HOUSE
	POLICE STATIO				R93,AROUND THE CIRCLE, PROCEED STRAIGHT PASSING INANDA PRESS WAY, TURNING LEFT INTO DALMENY ROAD, CONTINUE
	RETURN.				
	RETURN ALONG N2,LEFT INTO M INTO NORTH CO	3 NEWLANDS EXPRESS WAY, INTO MR93, ALON 125 OFF-RAMP, (LEFT INTO M21 (INANDA ROAD	NG MR93, INTO KWA), ALONG M21, INTO	AM/ D SI	ED ALONG NEWLANDS EXPRESS WAY TO GWALA'S HOUSE AND ASHU HIGHWAY (M25), ALONG M25, RIGHT INTO N2, ALONG EA COW LAKE ROAD, RIGHT INTO NORTH COAST ROAD, RIGHT M19 (UMGENI ROAD) INTO UMGENI ROAD (R102), ALONG UMGENI
12.7	2206OA21004R0	00049214 - NGONGWENI TO DURBAN			
	P138, TURING R CONTINUE ALO OFFICE BUILDIN	RIGHT AFTER PASSING EMASTEBHENI, CONTIN NG THE ROAD TURNING RIGHT INTO OLD MAC	IUE ALONG THE RO. HOBENI ROAD, ALC CONTINUE PASSING	AD DNC G V	TRAFFIC CIRCLE INTO NEWLANDA EXPRESS WAY (P138), ALONG P138, TURNING RIGHT AFTER PASSING EMASTEBHISINI, G OLD MACHOBENI ROAD, TURN LEFT NEAR THE OLD POST /USUKUKHANYA PRIMARY SCHOOL. AT THE T-JUNCTION WITH M27 I TAXI RANK ON M25/MR93.
12.8	2206OA21004R0 NAMIBIA TO DU	0049215 - EMTSHEBHENI TO DURBAN VIA NAM RBAN	IIBIA (INANDA):		
	FROM THE STA POLICE STATIO ROAD TO NAMIE NEWLANDS EXF M21 OFF-RAMP	RTING POINT AT EMTSHEBHENI TAXI RANK ON N, ALONG NEWLANDS EXPRESS WAY, TURNIN BIA, CONTINUE ALONG AN UN-NAMED ROAD, T RESS WAY, INTO MR93, ALONG MR93, INTO KI	G INTO F16 TREE R URN RIGHT INTO F WAMASHU HIGHWA TERSECTION WITH	16 [.] 16 [.]	R93 AROUND THE CIRCLE, PROCEED STRAIGHT PASSING INANDA D, ALONG F16 TREE ROAD, TURNING LEFT INTO AN UN-NAMED TREE ROAD, RIGHT INTO NEWLANDS EXPRESS WAY, ALONG M25), ALONG M25, TURN RIGHT INTO N2, ALONG N2, LEFT INTO 9 (UMGENI ROAD), LEFT INTO M19, INTO UMGENI ROAD (R102),

		transport Department: Transport		GAZETTE LGKZNG18-2020-DEC REGION: ALL
	ASSOLUTINE SUME	Province of KwaZulu-Nata	l	REGION. ALL
12.9	INANDA GLEBE/ N/ TRAFFIC CIRCLE, I DRIVE, ALONG BH INTO ITHENDE DR	INTO NEWLANDS EXPRESS WAY (P1 IEKUZULU DRIVE, TURN LEFT INTO / IVE PASSING THE FIRST LEFT, TURN		MASTEBHISINI OR TURN LEFT INTO BHEKUZULU RNING TO BHEKUZULU DRIVE OR TURNING LEFT Y, ALONG THIS ROAD UNTIL THE T-JUNCTION
12.10	FROM EMTSHEBH	F-RAMP TO THE M41, RIGHT INTO TH		
12.11	FROM ANY OF THE INTO MR93, ALONG ALONG THE N3, IN RIGHT INTO SOLD RETURN ROUTES:	TO OLD DUTCH ROAD ? (LEFT INTO IERS WAY AND PROCEED TO SOLDI	(M25), ALONG M25 TURN RIGHT INTO THE N2, A CENTENARY ROAD AND PROCEED TO CENTEN ERS WAY TAXI RANK AND RETURN AS FOLLOW;	ARY ROAD TAXI RANK) OR (INTO ALICE STREET, S:
	REVERSE. 4.2. FROM SOLDIE		WESTERN FREEWAY, M3 AND RETURN TO STAI	Y (N3) AND RETURN TO THE STARTING POINT AS
			URBAN : VIA NORTH COAST ROAD: IWAY (M25), ALONG M25, INTO NORTH COAST R	OAD, INTO UMGENI ROAD AND CONTINUE AS
12.12	FROM EMTSHEBH LEFT INTO AN OFF UMHLANGA ROCK RETURN ROUTE:	-RAMP TO THE M41, RIGHT INTO TH		
		/ED TAXI RANK IN TANAGER WAY, A	LONG TANAGER WAY, RIGHT INTO LAGOON DRI	IVE, RIGHT INTO LIGHTHOUSE ROAD, INTO
	RIGHT INTO THE C	DN-RAMP TO THE M41, ALONG THE N KWAMASHU HIGHWAY, ALONG M25	/41, LEFT INTO THE N2, ALONG THE N2, LEFT IN 5, INTO MR93, AND PROCEED TO EMTSHEBHENI	TO THE OFF-RAMP TO KWAMASHU HIGHWAY TAXI RANK ON M25/MR93.
	UMHLANGA ROCK INTO MR93 AND PI RESTRICTION	ROCEED TO EMTSHEBHENI TAXI RA	ROAD, RIGHT INTO NORTH COAST ROAD, INTO K NK ON M25/MR93. ROCKS DRIVE AND BLACKBURN ROAD ON RETI	
	ONLY ON FORWAR	RD LEG.		Shin LEG, FASSEINGERS TO BE BROTTED OF
12.13	FROM EMTSHEBH		N VIA MSHAYAZAFE. IG M25, TURN RIGHT INTO KWAMSHAYAZAFE (O ALONG THE NARROW ROAD AND RETURN TURN	
12.14	PUTCO DEPORT/S MEMEORIAL/KWAM JUST AFTER THE S	MAWULA, TURN LEFT INTO A ROAD (SPORTS GROUND, CONTINEU PASS	TSHEBHENI TAXI RANK ON M25/MR93, ALONG M OPPOSITE THE ROAD LEADING TO THE OLD PUT ING KWASAWOTI, AT THE T-JUNCTION TURN RIG SING THE SPORTS GROUND, TURN LEFT INTO M	TCO DEPORT, ALONG THIS ROAD TURNING LEFT
12.15	2206OA2206LS000	49211 - 1.4 MTSHEBHENI TO DURBA	N VIA NGOQOKAZI.	
	M27, LEFT INTO MI ROAD)OFF-RAMP,	ING POINT AT EMTSHEBHENI TAXI F R93/M25, ALONG M25, INTO KWA-MA LEFT INTO M21, INTO SEA COW LAW	RANK ON MR25/MR93,ALONG MR93 AROUND THE SHU HIGHWAY(M25), TURN RIGHT INTO N2, ALO (E ROAD, RIGHT INTO NORTH COAST ROAD, INT IIGHT INTO WARWICK AVENUE, INTO CENTENAF	ONG THE N2, TURN LEFT INTO THE M21 (INANDA O SOLDIER'S WAY AND PROCEED TO SOLDIER'S
12.16	2206OA2206LS000 CONGO TO DURBA	49212 - 1.5 EMTSHEBHENI TO DURB. AN	AN VIA CONGO INANDA:	
	FROM THE START TURNING RIGHT IN TURN LEFT INTO N AND PROCEED TO PROCEED TO CEN ALTERNATIVELY	ING POINT AT EMSTHEBHENI TAXI F NTO UN-NAMED ROAD AND PROCEE MR93, ALONG MR93, INTO KWAMASH SOLDIER'S WAY TAXI RANK), OR (F ITENARY ROAD TAXI RANK).	D TO CONGO AND RETURN ALONG THE SAME F 1U HIGHWAY (M25), INTO NORTH COAST ROAD (1IGHT INTO LEOPOLD STREET, RIGHT INTO WAR	R12), INTÓ UMGENI ROAD, (INTÓ SOLDIER'S ŴAY WICK AVENUE, INTO CENTENARY ROAD, AND
	STREET, LEFT INT SOLDIER'S WAY TA WARWICK AVENUE RUSSEL STREET,	O ORDNANCE ROAD, LEFT INTO SO AXI RANK) SOLDIER'S WAY, RIGHT II E, INTO CENTENARY ROAD AND PRO LEFT INTO LEOPOLD SREET, RIGHT D LEOPOLD STREET, RIGHT INTO WA	O BRICKHILL ROAD, INTO POINT ROAD, RIGHT II LDIER'S WAY, RIGHT INTO QUEEN STREET, RIGH ITO QUEEN STREET, INTO RUSSEL STREET, LE DOEED TO CENTENARY ROAD TAXI RANK. SOLD INTO WARWICK AVENUE, INTO CENTENARY RO ARWICK AVENUE, RIGHT INTO ALICE STREET, RI	HT INTO FIELD STREET AND PROCEED TO FT INTO LEOPOLD STREET, RIGHT INTO JIER'S WAY, RIGHT INTO PINE STREET, INTO JAD AND PROCEED TO CENTENARY ROAD TAXI
12.17	FROM INANDA TO		ONLY, NO PICKING UP OR SETTING DOWN OF P	ASSENGERS EN ROUTE.
12.18	FROM EMTSHEBH AMATIKWE(SS), AM ALONG N2, LEFT IN	ND RETURN ALONG M27, TURN LEFT	NG MR93, AROUND THE CIRCLE, PROCEED TUR F INTO MR93, ALONG MR93, INTO KWAMASHU HI I, LEFT INT INTO INANDA ROAD, ALONG INANDA	GHWAY(M25), ALONG M25, RIGHT INTO N2,



transport

Transport Province of KwaZulu-Natal

GAZETTE

REGION: ALL

12.19 KZPRERC2716866 - EMTSHEBHENI/BHAMBAYI TO PINETOWN

FROM EMTSHEBENI TAXI RANK LEFT TO M25, PICK UP PASSENGERS, LEFT TO ANATORIA, PICK UP PASSENGERS, RIGHT TO XOLANI MNGADI, PICK UP PASSENGERS, RIGHT TO JABU BLOSE, RIGHT TO PAT MARSHALL, AND RETURN BACK ON PAT MARSHALL, LEFT TO MACHWANE MZIMELA ROAD, RIGHT TO MADALA NJIYELA ROAD, RIGHT TO WHITE CITY, PASS RAMA TUCK SHOP, LEFT TO MACHWANE MZIMELA ROAD, RIGHT TO UNNAMED ROAD RIGHT TO MADALA NJIYELA ROAD, RIGHT TO WHITE CITY, PASS RAMA TUCK SHOP, LEFT TO MACHWANE MZIMELA ROAD, RIGHT TO UNNAMED ROAD RIGHT TO MADALA NJIYELA ROAD, RIGHT TO SIPHO DUBE ROAD IN WHITE CITY, LEFT TO UNNAMED ROAD, LEFT TO BEN MGOBHOZI CLOSE, LEFT TO MACHWANE MZIMELA ROAD, RIGHT TO SIPHO DUBE ROAD, LEFT TO MBUSO SHANGASE ROAD, RIGHT TO GUGU NGUBANE STREET, LEFT TO UNNAMED ROAD, LEFT TO UNNAMED ROAD AGAIN, LEFT TO M25, RIGHT TO M5, LEFT TO SHEPSTONE ROAD, RIGHT TO CROMPTON ROAD, RIGHT TO JOSIAH GUMEDE, INTO HENRY PENNINGTON ROAD, BECOMES RICHMOND ROAD, LEFT TO ANDERSON, RIGHT TO KINGS ROAD, INTO RANK NO. 149 IN PINETOWN NEXT TO CHICKEN AND RETURN ON THE SAME ROUTE.

ALTERNATIVE ROUTE TO PINETOWN

FROM EMTSHEBENI TAXI RANK LEFT TO M25, PICK UP PASSENGERS, LEFT TO ANATORIA, PICK UP PASSENGERS, RIGHT TO XOLANI MNGADI, PICK UP PASSENGERS, RIGHT TO JABU BLOSE, RIGHT TO PAT MARSHALL, AND RETURN BACK ON PAT MARSHALL, LEFT TO MACHWANE MZIMELA ROAD, RIGHT TO MADALA NJIYELA ROAD, RIGHT TO WHITE CITY, PASS RAMA TUCK SHOP, LEFT TO MACHWANE MZIMELA ROAD, RIGHT TO UNNAMED ROAD, RIGHT TO UNNAMED ROAD, RIGHT TO UNNAMED ROAD, ADAD AGAIN, RETURN BACK ON UNNAMED ROAD IN WHITE CITY, LEFT TO MACHWANE MZIMELA ROAD, RIGHT TO UNNAMED ROAD, NOAD AGAIN, RETURN BACK ON UNNAMED ROAD IN WHITE CITY, LEFT TO UNNAMED ROAD, LEFT TO BEN MGOBHOZI CLOSE, LEFT TO MACHWANE MZIMELA ROAD, RIGHT TO SIPHO DUBE ROAD, LEFT TO MBUSO SHANGASE ROAD, RIGHT TO GUGU NGUBANE STRET, LEFT TO UNNAMED ROAD, LEFT TO UNNAMED ROAD AGAIN, LEFT TO M25, PICK UP PASSENGERS, RIGHT TO JOIN N2, OFFRAMP TO M19, OFFRAMP TO ST. JOHNS AVENUE, RIGHT TO JOSIAH GUMEDE, RIGHT TO ALEXANDRA ROAD, SET DOWN PASSENGERS, RIGHT TO TRAFFORD ROAD, INTO HENRY PENNINGTON ROAD, BECOMES RICHMOND ROAD, LEFT TO ANDERSON, RIGHT TO KINGS ROAD, INTO RANK NO. 149 IN PINETOWN NEXT TO CHICKEN LICKEN AND RETURN ON THE SAME ROUTE.

 NOTE: ON RETURN TRIP THE VEHICLE SETS DOWN PASSENGERS FROM M25 AND AROUND INANDA AREA.

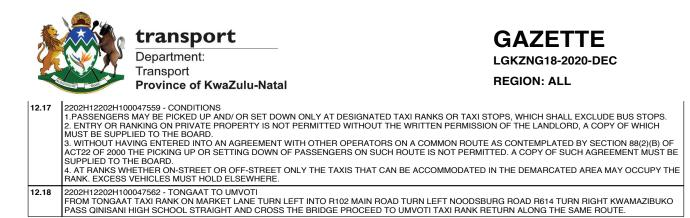
 12.20
 KZPRERC2716915 - EMTSHEBHENI/ MVABA, OGODWENI TO DURBAN

FROM EMTSHEBENI RIGHT TO M27, LEFT TO JOHN NXUMALO, RIGHT TO MVABA ROAD, RIGHT TO JOHN NXUMALO ROAD, LEFT TO UNNAMED ROAD, RIGHT TO UNNAMED ROAD TO OGODWENI, RETURN BACK ON UNNAMED ROAD, RIGHT TO JOHN NXUMALO ROAD, RIGHT TO MAFUKUZELA HIGHWAY LEFT TO M25, PICK UP PASSENGERS, RIGHT TO N2, LEFT TO INANDA ROAD, INTO SEA COW LAKE ROAD, RIGHT NORTH COAST ROAD, INTO SOLDIERS WAY AND PROCEED TO SOLDIERS WAY TAXI RANK OR RIGHT TO LEOPOLD STREET, RIGHT TO WARWICK AVENUE, INTO CENTENENTARY ROAD AND PROCEED TO CENTENENTERY ROAD TAXI RANK.

12.21 KZPRERC2716964 - EMTSHEBHENI/ ETAFULENI TO DURBAN

FROM EMTSHEBENI TAXI RANK RIGHT TO M27 PICK UP PASSENGERS, RIGHT TO UNNAMED ROAD, PICK UP PASSENGERS, RIGHT TO UNNAMED ROAD AGAIN, RIGHT TO UNNAMED ROAD AGAIN, LEFT TO UNNAMED ROAD, PICK UP PASSENGERS, RETURN BACK ON UNNAMED ROAD, LEFT TO UNNAMED ROAD, PICK UP PASSENGERS, RETURN BACK ON UNNAMED ROAD TO THE AREA CALLED MPUMALANGA 1 PICK UP PASSENGERS, INTO MPUMALANGA 2 PICK UP PASSENGERS, LEFT TO M27, PICK UP PASSENGERS, LEFT TO M25, PICK UP PASSENGERS, RIGHT TO N2, LEFT TO INANDA ROAD, (M21), OFFRAMP, LEFT TO INANDA ROAD, INTO SEA COW LAKE ROAD, RIGHT TO NORTH COAST ROAD, INTO UMGENI ROAD, INTO SOLDIERS WAY AND PROCEED INTO SOLDIERS WAY TAXI RANK.

		transport		GAZETTE	
9		Department:		LGKZNG18-2020-DEC	
4	ALL DELINGTER SALES	Transport Province of KwaZulu-Natal		REGION: ALL	
1)	Application Nun	nber: APP0125736	2)	Gazette Number: LGKZNG18-2020-DEC	
3)	ID NO. 73050554	GANI SIKHAKHANE 139083 QALOKUHLE TAXI ASSOCIATION	4)	Applicant Address: 86 BRICKFIELD ROAD OVERPORT DURBAN 4000	
5)	Existing Licence ID NO. NOT APP	Holder: NOT APPLICABLE	6)	Existing Licence Holder Address: NOT APPLICABLE	
7)	Type of applicat	ion: NEW OPERATING LICENCE	8)	Operating Licence Number: LGKZN0903000128	
9)	Vehicle Type: M	INIBUS TAXI	10)	1 X 9-16 (SEATED) + 0 (STANDING)	
11)	Region: ILEMBE				
12.1	FROM TONGAAT	047542 - TONGAAT CBD TO BELVERDERE TAXI RANK TO BELVEDERE IE TURN RIGHT INTO MAIN ROAD R102 TURN R	IGHT INTO DAHLJA F	ROAD TO STATION AND PROCEED TO RANK.	
12.2	FROM TONGAAT	047543 - TONGAAT CBD TO BHAMSHELA TO BHAMSHELA IE TURN LEFT AT ROBOT TO R102 MAIN ROAD	TURN LEFT R614 TA	KE NOORDSBURG ROAD AND PROCEED TO BHAMSHELA TAXI	
12.3	FROM TONGAAT	047544 - TONGAAT TO CHIBINI TAXI RANK ON MARKET LANE TURN LEFT INT(HT PASS DEDA SCHOOL AND PROCEED TO TH		URN LEFT INTO NOODSBURG ROAD (R614),PASS BHAMSHELA TAXI (AND RETURN ALONG THE SAME ROUTE.	
12.4	2202H12202LC00047547 - TONGAAT TO PINETOWN FROM TONGAAT TAXI RANK ON MARKET LANE TURN INTO R102 MAIN ROAD INTO MAIN ROAD (R102) INTOM41 SOUTH ONTO N2 WEST INTO N3 ONTO M13 JS MRWICK HIGHWAY TAKE OLD MAIN ROAD OFF-RAMP RIGHT INTO OLD MAIN ROAD INTO ANDERSON STREET TO PINETOWN TAXI RANK AND RETURN ALONG THE SAME ROUTE.				
12.5	2202H121005B10047549 - TONGAAT AT EMPANGENI TONGAAT TAXI RANK TO EMPANGENI TONGAAT TAXI RANK ON MARKET LANE TURN LEFT INTO R102 MAIN ROAD PASS GINGINDLOVU PASS FELIXTON TO R34 TURN LEFT AND PROCEED TO THE EMPANGENI TAXI RANK NEAR BOXER SUPERMARKET AND RETURN ALONG THE SAME ROUTE.				
12.6	FROM CHIBINI T			BHAMSHELA PASS NSUZE POLICE STATION PASS KWAMAZIBUKO NGAAT TAXI RANK AND RETURN ALONG THE SAME ROUTE.	
12.7	FROM BHAMSHE	047554 - BHAMSHELA TO KWA-MAPHUMULO ELA TAXI RANK ROAD R614 PASS NSUZE POLIC JRN TOWARDS KWA-MAPHUMULO TAXI.	E STATION LEFT TUP	RN TO QINISANI SCHOOL CROSS THE BRIDGE TO UMVOTI T	
12.8			DALTON TAXI RANK	AND RETURN ALONG THE SAME ROUTE. RANK RETURN ALONG	
12.9	FROM TAXI RAN			NG OFF, PASS QINISANI SCHOOL UP TO FAIRBREEZE IGHT INTO MARKET LANE TO TONGAAT TAXI RANK.	
12.10	FROM TONGAAT	TREET AND PROCEED TO STANGER TAXI RANI		URN LEFT INTO CHIEF ALBERT LUTHULI STREET, TURN RIGHT SHOPPING CENTRE AND FROM STANGER TO TONGAAT TAXI RANK	
12.11	FROM TONGAAT	ITO IRELAND STREET AND PROCEED TO THE 1) R102 MAIN ROAD, T FAXI RANK ON IRELA	URN LEFT INTO VINCENT DICKSON STREET, TURN LEFT INTO WICK ND STREET AND FROM VERULAM TO TONGAAT TAXI RANK ALONG	
12.12	FROM TONGAAT			RN LEFT AT NOORDSBURG ROAD,R614,PASS NEWTOWN, SBHUDU, RETURN TO TONGAAT TAXI RANK ALONG THE SAME ROUTE.	
12.13	FROM TONGAAT BOYD HIGHWAY DRIEFONTEIN T	2202H12202H100047539 - TONGAAT TO BALLITO FROM TONGAAT TAXI RANK ON MARKET LANE TURN LEFT TO THE MAIN ROAD R102 TURN LEFT ONTO WATSON HIGHWAY (M43) TURN LEFT ON LEO BOYD HIGHWAY (M4) TURN RIGHT INTO BALLITO DRIVE (M4),LEFT INTO COMPENSATION BEACH ROAD TO DRIEFONTEIN TAXI RANK .FROM DRIEFONTEIN TAXI RANK ALONG COMPENSATION BEACH ROAD RIGHT INTO HAWKINS ROAD BALLITO DRIVE (M4) ACROSS N2 LEFT INTO R102 TO MAIN ROAD TONGGAT, RIGHT INTO MARKET ROAD TO TONGAAT TAXI RANK			
12.14	FROM TONGAAT	1047541 - TONGAAT TO LA MERCY TAXI RANK ON MARKET LANE TURN LEFT AT N N AVENUE, LEFT AT SOUTH BEACH ROAD TO F		GHT AT WATSON HIGHWAY (M43)RIGHT AT GENAZZANO ROAD, RETURN ALONG THE SAME ROUTE.	
12.15	2202H12100CV10047545 - TONGAAT TO MAPHUMULO FROM TONGAAT TAXI RANK ON MARKET LANE TO R102 MAIN ROAD TURN LEFT TO NOODSBURG ROAD R614, TURN RIGHT INTO KWAMAZIBUKO, PASS QINISANI HIGH SCHOOL PROCEED INTO CROSS THE BRIDGE PASS UMVOTI AND PROCEED TO KWA-MAPHUMULO TAXI RANK AND RETURN ALONG THE SAME ROUTE.				
12.16	FROM TONGAAT CHURCH STREE		G CHURCH STREET I	02)INTO M41 TURN SOUTH ON THE N2 TURN WEST ON N3 TAKE RIGHT INTO EAST STREET, LEFT INTO PIETERMARITZ STREET ETURN ALONG THE SAME ROUTE.	



		transport		GAZETTE	
2		Department:			
		Transport		REGION: ALL	
	SUSSELIALUNE SUSIE	Province of KwaZulu-Natal		nEGION. ALL	
1)		nber: APP0097109	2)	Gazette Number: LGKZNG18-2020-DEC	
	Applicant: TM N ID NO. 65051252 Association: ST		4)	Applicant Address: PO BOX 1435 NEW GERMANY KWAZULU NATAL 3620	
	Existing Licence ID NO. NOT APP	Holder: NOT APPLICABLE LICABLE	6)	Existing Licence Holder Address: NOT APPLICABLE	
7)	Type of applicat	ion: NEW OPERATING LICENCE	8)	Operating Licence Number: NOTAVAILABLE	
9)	Vehicle Type: M	INIBUS	10)	1 X 15 (SEATED) + 0 (STANDING)	
Ļ,	Region: DURBA				
12.1	2206R621004R00	0048150 - ST WENDOLINS TO DURBAN			
				OND ROAD) TURN RIGHT INTO N3 TURN LEFT INTO OLD DUCHT LISH MARKET, RIGHT INTO WARWICK AVENUE RANK NO.107 AND	
	TURN LEFT INTO STREET, TURN I	OLD DUTCH ROAD, JOINING ALICE STREET TURN RIGHT II	NTO SOL SERVICE	R, TURN LEFT INTO M1 (RICHMOND ROAD) TURN RIGHT INTO N3 DIERS WAY, RIGHT INTO PINE STREET, TURN RIGHT INTO RUSSEL ROAD TO ENGLISH MARKET, RIGHT INTO WARWICK AVENUE	
	RIGHT INTO N3,		, RIGHT	TO LUGANDA, TURN LEFT INTO INTAKE ROAD, TURN LEFT M1 TURN SERVICE ROAD BEHIND ENGLISH MARKET, TURN LEFT INTO WENDOLINS TAXI RANK.	
	SAVANNA DRIVE	E, TURN RIGHT INTO M1, TURN LEFT INTO HANS DETTMAN H O STAPLETON ROAD, TURN RIGHT M13, TURN LEFT INTO N BEHIND ENGLISH MARKET, RIGHT INTO WARWICK AVENUE	HIGHWA 13, TURN	TO LUGANDA TURN RIGHT INTO THORNTREE AVENUE JOINING Y (M34) INTO LIMPUS ROAD, LEFT INTO (M5) UNDERWOOD ROAD, I LEFT INTO OLD DUTCH ROAD, RIGHT MARKET ROAD, RIGHT INK NO.107 AND BACK TO WELBEDATCH WEST AND ST	
12.2	2206R621004R00	0048151 - ST WENDOLINS - DURBAN VIA JACOBS			
	TURN RIGHT INT QUALITY STREE	O M1 (HIGGINSON HIGHWAY), TURN LEFT INTO SOUTH CO.	AST ROA	RN RIGHT INTO THORNTREE AVENUE JOINING SAVANNA DRIVE, D (R102) TURN LEFT INTO BARRIER LANE, TURN LEFT INTO SHT INTO M4 PROCEED TO DURBAN, TURN LEFT INTO SMITH JE AND RETURN TO ST WENDOLINS TAXI RANK.	
12.3	2206R62206RK0	0051171 - ST WENDOLINS TO PINETOWN			
	HOSPITAL ROAD LEFT INTO M1 (F RIGHT INTO ALE	D, LEFT INTO MARIANHILL HOSPITAL TAXI RANK AND BACK RICHMOND ROAD) TURN LEFT INTO WESTMEAD ROAD, TUR	INTO HO N RIGHT	ROAD) TURN LEFT INTO ABBOT FRANCIS ROAD, TURN RIGHT INTO SPITAL ROAD, TURN LEFT INTO ABBOT FRANCIS ROAD, TURN INTO CIRCUIT ROAD, TURN RIGHT INTO CLARK ROAD, TURN GOLD MAIN ROAD, TURN RIGHT INTO ANDERSON ROAD STRAIGHT	
	ROAD), TURN LE HOSPITAL ROAD INTO CIRCUIT R	EFT INTO ABBOT FRANCIS ROAD, TURN RIGHT INTO HOSPIT , TURN LEFT INTO ABBOT FRANCIS ROAD, TURN LEFT INTO OAD, TURN RIGHT INTO CLARK ROAD, TURN RIGHT INTO AN AN RIGHT INTO ANDERSON ROAD STRAIGHT INTO ANDERS	TAL RÓA D M1 (RIO LEXANDI	URN RIGHT INTO INTAKE ROAD, TURN LEFT INTO M1 (RICHMOND D, LEFT INTO MARIANHILL HOSPITAL TAXI RANK AND BACK INTO CHMOND ROAD) TURN LEFT INTO WESTMEAD ROAD, TURN RIGHT ER ROAD, TURN LEFT INTO M1 (RICHMOND ROAD) BECOMING OLD RANK AND BACK TO KLAARWATER TAXI RANK AND ST	
	INTO M1 (RICHM RANK AND BACK WESTMEAD ROA (RICHMOND ROA	OND ROAD), TURN LEFT INTO ABBOT FRANCIS ROAD, TURI K INTO HOSPITAL ROAD, TURN LEFT INTO ABBOT FRANCIS AD, TURN RIGHT INTO CIRCUIT ROAD, TURN RIGHT INTO CL	n Right Road, T .ark Ro Son Ro.	ROAD TO LUGANDA, TURN LEFT INTO INTAKE ROAD, TURN LEFT INTO HOSPITAL ROAD, LEFT INTO MARIANHILL HOSPITAL TAXI URN LEFT INTO M1 (RICHMOND ROAD) TURN LEFT INTO AD, TURN RIGHT INTO ALEXANDER ROAD, TURN LEFT INTO M1 AD STRAIGHT INTO ANDERSON TAXI RANK AND BACK INTO	
	FROM ST WENDOLINS TAXI RANK TO WELDEDATCH WEST INTO DERMAT ROAD TURN RIGHT TO THORNTREE AVENUE JOINING SAVANNA DRIVE, TURN LEFT INTO M1 (RICHMOND ROAD) TURN LEFT INTO ABBOT FRANCIS ROAD, TURN RIGHT INTO HOSPITAL ROAD, LEFT INTO MARIANHILL HOSPITAL TAXI RANK AND BACK INTO HOSPITAL ROAD, TURN LEFT INTO ABBOT FRANCIS ROAD, TURN LEFT INTO M1 (RICHMOND ROAD) TURN LEFT INTO WESTMEAD ROAD, TURN RIGHT INTO CIRCUIT ROAD, TURN RIGHT INTO CLARK ROAD, TURN RIGHT INTO ALEXANDER ROAD, TURN LEFT INTO M1 (RICHMOND ROAD) BECOMING OLD MAIN ROAD.				
12.4	2206R62209WC0	0048152 - ST WENDOLINS TO ISIPINGO			
	TURN RIGHT INT		AST ROA	RN RIGHT INTO THORNTREE AVENUE JOINING SAVANNA DRIVE, AD (R102) TURN LEFT INTO PRINCE MCWAYIZENI DRIVE, LEFT INTO WELBEDATCH WEST AND ST WENDOLINS TAXI RANK.	

		transport Department: Transport Province of KwaZulu-Natal		GAZETTE LGKZNG18-2020-DEC REGION: ALL
1)	Application Num	ber: APP0125738	2)	Gazette Number: LGKZNG18-2020-DEC
3)	Applicant: V SHI ID NO. 80080702 Association: DO		4)	Applicant Address: 8 NAIDOO KNOLL ROAD TONGAAT SAIBS HILL 4399
5)	Existing Licence ID NO. NOT APP	• Holder: NOT APPLICABLE LICABLE	6)	Existing Licence Holder Address: NOT APPLICABLE
7)	Type of applicat	ion: NEW OPERATING LICENCE	8)	Operating Licence Number: NOTAVAILABLE
9)	Vehicle Type: M	INIBUS	10)	1 X 15 (SEATED) + 0 (STANDING)
11)	Region: ILEMBE		-	
12.1	BALLITO VIA SHA FROM BALLITO E UMHLALI,SHAKA	047557 - SHAKASKRAAL - TONGAAT AKASKRAAL TO TONGAAT 3USINESS PARK TAXI RANK (PICK UP PASSENGERS) JOII HEAD,COMPENSATION AND FRASERS AND DROPPING C SERS,SHAKASHEAD,COMPENSATION ,UMHLALI, SHAKASI	OFF IN TOW	IN CENTRE AT TONGAAT TAXI RANK AND RETURN ALONG SAME
12.2	FROM BALLITO E OCEAN DRIVE, S TOWNSHIP,GLE	SHEFFIELD DRIVE, MR474, N2 TO SHAKA'S HEAD, R102, UMI	HLALI VILLA	ALIITO DRIVE, COMPENSATION BEACH ROAD, DOLPHIN CRESCENT, AGE,R102 TO SHAKA KRAAL, NKOBONGO 2 TO STANGER TOWN CENTRE AND RETURN ALONG SAME ROUTE
12.3	FROM BALLITO E BALLITO DRIVE,			AN DRIVE, DOLPHIN CRESCENT, COMPENSATION BEACH ROAD, N HIGHWAY TO TONGAAT TOWN CENTRE FOR DROP OFF AND
12.4	FROM BALLITO E	1047561 - BALLITO TO DURBAN BUSINESS PARK TAXI RANK,PICK UP,ALONG M4 SOUTH,Z D BALLITO BUSINESS PARK.	ZIMBALI (PI	CK UP) TO DURBAN CITY CENTRE PICK UP AND RETURN ALONG
12.5			A ROAD,R3	4, TO "A" TAXI RANK DROPPING OFF ONLY AND RETURN EMPTY TO
12.6	2206LS2206LS00	047564 - BALLITO TO DRIEFONTEIN		
		BUSINESS PARK TAXI RANK, PICK UP,SHAKASKRAAL TAX D BALLITO BUSINESS PARK TAXI RANK.	(I RANK TO	DRIEFONTEIN (DROP OFF AND PICK UP) AND RETURN ALONG
12.7	FROM BALLITO E	047565 - BALLITO TO GLENDALE 3USINESS PARK,PICKING UP AND DROPPING OFF ALONO SAME ROUTE TO BALLITO BUSINESS PARK PICKING UP	3 N2, SHAK & DROPPI	ASHEAD, UMHLALI, BHIDAKHONA PRIMARY, GLENDALE SAPS AND NG OFF ALONG THE ROAD.

		transport Department: Transport Province of KwaZulu-Natal		GAZETTE LGKZNG18-2020-DEC REGION: ALL	
1)	Application Nur	nber: APP0125745	2)	Gazette Number: LGKZNG18-2020-DEC	
3)	Applicant: SE M ID NO. 56062453 Association: ILL		4)	Applicant Address: 30 WANDA CELE ROAD AMANZIMTOTI 4126	
5)	Existing Licence ID NO. NOT APP	e Holder: NOT APPLICABLE °LICABLE	6)	Existing Licence Holder Address: NOT APPLICABLE	
7)	Type of applicat	tion: NEW OPERATING LICENCE	8)	Operating Licence Number: NOTAVAILABLE	
9)	Vehicle Type: M		10)	1 X 15 (SEATED) + 0 (STANDING)	
11) 12.1	Region: NINGIZ	MU 1 0053543 - ILLOVU TOWNSHIP TO DURBAN.			
12.2	FROM APPROVED TAXI RANK SITUATED AT RAINBOW PARK ILLOVU TOWNSHIP, ALONG R603 TURN LEFT INTO ROAD 10570 AND CROSS ILLOVU 7 (GRAVEL ROAD) AND TURN LEFT INTO ROAD 10160 AND TURN RIGHT INTO R603 PASS KWA SHOZI STORE TURN RIGHT INTO M37, PASS KIALENI ROAD (D995) PASS WOODHOUSE STORE INTO MOSS KOLNIK ROAD, CROSS N2 BRIDGE AND TURN LEFT INTO KINGSWAY ROAD, PASS KINGSWAY HOSPITAL AND CROSS UMBONGITWINI RIVER AND FIND PROSPECTION ROAD PASS HOME AFFAIRS OFFICES ON THE LEFT HAND SIDE CROSS THE ROBOTS AT THE CROSS SECTION OF JOINER ROAD AND PROSPECTION ROAD, TURN RIGHT INTO EAST THE AVE, PASS CALTEX GARAGE ON THE LEFT HAND SIDE AND TURN RIGHT INTO JOINER ROAD SURROUNDING TOYOTA MANUFACTURING COUNTRY AND TURN LEFT INTO PROSPECTION				
12.3	ROAD AND TURN RIGHT INTO AN APPROVED TAXI RANK NEAR HOME AFFAIRS OFFICES AND RETURN 2209WC2206QO00053548 - ILLOVO TOWNSHIP TO AMANZIMTOTI. FROM APPROVED TAXI RANK AT RAINBOW PARK SITUATED ALONG R603 IN ILLOVU TOWNSHIP, TURN LEFT INTO ROAD 10570 AND CROSS ILLOVO 7 ROAD AND TURN RIGHT INTO 10080 AND CONTINUE INTO ROAD 83803 AND UNNAMED GRAVEL ROAD AND TURN RIGHT INTO SEADONE ROAD PASS BHEKULWANDLE RESERVE AND TURN LEFT INTO SCHOOL ROAD, CROSS N2 FREEWAY BRIDGE AND LEFT INTO KINGSWAY ROAD AND TURN RIGHT INTO AN APPROVED TAXI RANK IN AMANZIMTOTI NEAR RAILWAY STATION AND RETURN.				
12.4	2209WC2209WC00053545 - ILLOVO TOWNSHIP - ISIPINGO FROM ILLOVU TAXI RANK SITUATED AT RAINBOW PARK IN ILLOVU TOWNSHIP ALONG R603, TURN LEFT INTO ROAD 10570 AND CROSS ILLOVU 7 (GRAVEL ROAD) AND TURN LEFT INTO 10163 AND TURN RIGHT INTO R603 AND TURN RIGHT INTO 10080 AND TURN LEFT INTO 10070 AND TURN RIGHT INTO M37, PASS SHELENI ROAD (D995) AND PASS WOODHOUSE STORE. TURN LEFT INTO MASON ROAD, TURN RIGHT INTO OLD SOUTH COAST ROAD, PASS KWA MBONGWA STORES, CROSS UMBONGITWINI BRIDGE AND CROSS ROBOTS AND THE INTERSECTION OF M35 AND OLD SOUTH COAST ROAD, CROSS THE ROBOTS AT PLAT DRIVE AND OLD SOUTH COAST ROAD AND TURN LEFT AT THE ROBOTS AT PARDY ROAD AND TURN RIGHT INTO HILLVIEW ROAD AND TURN LEFT INTO HILLVIEW PLACE WHERE AN APPROVED TAXI IS SITUATED AND RETURN.				
12.5	FROM APPROVE 7 (GRAVEL ROA ILLOVU TOWNS TESTING GROU	D) AND TURN LEFT INTO ROAD 10163 AND TURN RIGH ⁻ HIP MUNICIPALITY OFFICES ON THE RIGHT HAND SIDE	F INTO R603 A , PASS ENGE	ALONG R603 TURN LEFT INTO THE ROAD 10570 AND CROSS ILLOVU AND TURN RIGHT INTO 10080 AND TURN LEFT INTO R603, PASS N GARAGE ON THE RIGHT HAND SIDE , PASS WINKLESPRUIT DAD ON THE ROBOTS, AND TURN RIGHT INTO AN APPROVED TAXI	
12.6	FROM APPROVE	00053551 - ILLOVU TOWNSHIP TO UMBUMBULU ED TAXI RANK IN ILLOVU TOWNSHIP PASS KWASHOZI S H SCHOOL, AND TURN RIGHT INTO P725 ROAD LEADIN	STORE, PASS	ADAM DIPPING TANK, PASS UMPUSHENI TRADING STORE PASS UMBULU RANK AND RETURN.	

	transport Department: Transport Province of KwaZulu-Natal		GAZETTE LGKZNG18-2020-DEC REGION: ALL		
1)	Application Number: APP0125835	2)	Gazette Number: LGKZNG18-2020-DEC		
3)	Applicant: P GAZU ID NO. 5312250884081 Association: ESIKHAWINI TAXI ASSOCIATION	4)	Applicant Address: P.O. BOX 1009 EMPANGENI 3910		
5)	Existing Licence Holder: NOT APPLICABLE ID NO. NOT APPLICABLE	6)	Existing Licence Holder Address: NOT APPLICABLE		
7)	Type of application: NEW OPERATING LICENCE	8)	Operating Licence Number: LKNKZN0125535		
9)	Vehicle Type: MINIBUS	10)	1 X 15 (SEATED) + 0 (STANDING)		
11)	Region: UTHUNGULU				
12.1	2207YW2207W300050647 - ESIKHAWINI TO RICHARDSBAY DEPART ESIKHAWINI TAXI RANK, TURN LEFT INTO MTHOMBONI ROAD DOWN THE B10 (P106), PAST MADLANKALA, TURN RIGHT INTO R34 (JC INTO BULLION BOULEVARD, THEN TURN LEFT INTO TAXI CITY RANK F	OHN ROSS PA	RKWAY), TURN LEFT WEST CENTRAL ARTERIAL CARRY STRAIGHT		
12.2	2207YW2207W300050648 - ESIKHAWINI TO RICHARDS BAY VIA ALTON 2. DEPART ESIKHAWINI RANK, LEFT INTO MTHOMBONI ROAD, RIGHT I THE B10 (P106), PAST MADLANKALA, TURN RIGHT INTO R34 (JOHN RO THE ROAD, OFF LOADING AT BUS STOP (MARINGINI), RETURN. STRAIGHT ACROSS ALUMINA ALLEE, OFF LOADING AT AMAI DOLLAR DRIVE, TURN RIGHT AND LEFT INTO BULLION BOULEVARD AI ROUTE.	SS PARKWAY _GAMATED, E), TURN RIGHT INTO ALUMINA ALLEË, 100 METRES AWAY FROM NGINE GARAGE, IKHWEZI DEPORT BELL, SHELL GARAGE, ZCBF,		
12.3					
12.4	2207YW2207XJ00050654 - ESIKHAWINI TO EMPANGENI LOT 63 DEPART ESIKHAWINI RANK, TURN LEFT INTO MTHOMBONI ROAD, STF PARKWAY), STRAIGHT INTO MAIN ROAD, OFF LOADING AT SPEEDY, T TOTAL GABAGE TURN BIGHT INTO MAXWELL STREET THEN LEFT IN	URN LEFT INT	O PRESIDENT SWART AVENUE, OFF LOADING AT CENTRAL PARK,		
12.5	TOTAL GARAGE, TURN RIGHT INTO MAXWELL STREET, THEN LEFT INTO LOT 63 TAXI RANK EMPANGENI AND RETURN ALONG THE SAME ROUTE. 2207YW2207W300050655 - ESIKHAWINI (MPEMBENI) TO RICHARDS BAY DEPART ESIKHAWINI TAXI RANK, TURN RIGHT INTO MTHOMBONI ROAD, CARRY STRAIGHT ACROSS MDLEBE MPUMA ROBOTS ALONG D887 TO MPEMBENI (LEXON TEA ROOM), TURN BACK ALONG D887, STRAIGHT DOWN THE B10 (P106), PAST MADLANKALA, TURN RIGHT INTO R34 (JOHN ROSS PARKWAY), TURN LEFT INTO WEST CENTRAL ARTERIAL, CARRY STRAIGHT TO BULLION BOULEVARD, THEN LEFT INTO TAXI CITY RANK RICHARDSBAY, ALONG THE SAME ROUTE.				
12.6	2207YW2207XJ00050657 - ESIKHAWINI (PORT DUNFORD) TO EMPANGE DEPART ESIKHAWINI RANK TO PORT DUNFORD, ALONG D537 TO KWA STRAIGHT TO MASONGO X ROADS, TURN LEFT INTO MDLEBE MPUMA MADLANKAL, TURN LEFT INTO R34 (JOHN ROSS PARKWAY), TURN LEF MOTORS, LEFT INTO B-RANK, BACK INTO MAIN ROAD, LEFT AND RIGH INTO LOT 63 TAXI RANK EMPANGNI, AND RETURN ALONG THE SAME F	AMOLI TEA RC A, RIGHT INTO FT INTO TANN IT INTO GRAN	MELONI (P106), CARRY STRAIGHT DOWNTHE B10 (P106), PAST ER ROAD, OFFLOADING AT KENTUCKY, POST OFFICE, EMRIC		
12.7	2207YW21004R10050659 - ESIKHAWINI TO DURBAN DEPART ESIKHAWINI RANK, CARRY STRAIGHT INTO D1567, TURN LEF ROAD, TURN LEFT INTO UMGENI ROAD, TURN RIGHT INTO LEOPOLD S STREET, OFF LOADING AT BEREA NEW MARKET DURBAN, RETURN AL	STREET, OFF	LOADING AT DURBAN STATION, CARRY STRAIGHT TO MARKET		



GAZETTE

LGKZNG18-2020-DEC

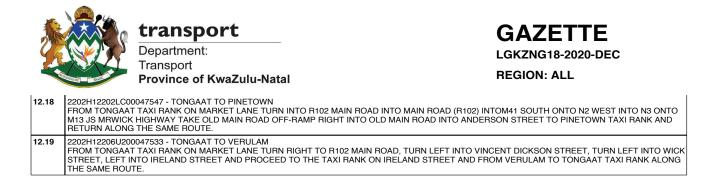
REGION: ALL

12.8 2207YW2207YW00050661 - 1. PASSENGERS MAY BE PICKED UP AND/OR SET DOWN ONLY AT DESIGNATED TAXI RANK OR TAXI STOP, WHICH SHALL EXCLUDE BUS STOPS.
2.ENTRY OR RANKING ON PRIVATE PROPERTY IS NOT PERMITTED WITHOUT WRITTEN PERMISSION OF THE LANDLORD, A COPY OF WHICH MUST BE SUPPLIED TO THE BOARD.
3.WITHOUT HAVING ENTERED INTO AN AGREEMENT WITH OTHER OPERATORS ON A COMMON ROUTE, AS CONTEMPLATED BY SECTION 88(2)(8) OF ACT 22 OF 2000, THE PICKING UP OR SETTING DOWN OF PASSENGERS ON SUCH ROUTE IS NOT PERMITTED. A COPY OF SUCH AGREEMENT MUST BE SUPPLIED TO THE BOARD.
4.AT RANKS, WHETHER ON – STREET OR OFF – STREET, ONLY THE TAXIS THAT CAN BE ACCOMODATED IN THE DEMARCATED AREA MAY OCCUPY THE RANK, EXCESS VEHICLES MUST HOLD ELSEWHERE AT DESIGNATED HOLDING AREAS.
5.RANK PERMITS OR LETTERS OF AUTHORITY MUST BE PRODUCED IN RESPECT OF ALL RANKS IN MUNICIPAL AREAS, IN PARTICULAR MAJOR TOWNS AND CITIES AND IN PARTICULAR INTER-PROVINCIAL DESTINATIONS.
6.THE ALLOCATION OF ANY ROUTE OR PORTION OF A ROUTE IS SUBJECT TO THE CONDITION THAT IT HAS BEEN APPROVED AND ALLOCATED IN GOOD FAIT AND THAT SUCH ROUTE WILL BE INVALID SHOULD IT TRANSPIRE THAT THE ROUTE OR PORTION THEREOF WILL, OR HAS CAUSED CONFLICT DUE TO IT HAVING BEEN APPROVED AND ALLOCATED IN INCORRECT OR FLASE INFORMATION SUPPLIED TO THE BOARD OR AS A RESULT OF AN ERROR. IN SUCH INSTANCE THE OPERATING LICENCE MUST BE ROON THE CONDITION THAT IS DECOMPLIED TO THE BOARD OR AS A RESULT OF AN ERROR. IN SUCH INSTANCE THE OPERATING LICENCE MUST BE ROON ON INCORRECT OR FALSE INFORMATION SUPPLIED TO THE BOARD OR AS A RESULT OF THE BOARD FOR CORRECTION.
7.THE VEHICLE MUST BE COVERED BY MOTOR VEHICLE INSURANCE AS WELL AS PERSONAL LIABILITY INSURANCE

		transport Department: Transport Province of KwaZulu-Natal		GAZETTE LGKZNG18-2020-DEC REGION: ALL	
1)	Application Nur	nber: APP0126028	2)	Gazette Number: LGKZNG18-2020-DEC	
3)	Applicant: T ZO ID NO. 3709120 Association: MF		4)	Applicant Address: A813 ZONDI ROAD MPUMALANGA HAMMARSDALE 3699	
5)	Existing Licenc ID NO. 3304135	e Holder: MR ZONDI 158080	6)	Existing Licence Holder Address: A813 ZONDI ROAD MPUMALANGA HAMMARSDALE 3699	
7)	Type of application	tion: DECEASED TRANSFER AND CONVERSION	8)	Operating Licence Number: 251119	
9)	Vehicle Type: N	IINIBUS TAXI	10)	1 X 9-16 (SEATED) + 0 (STANDING)	
11)	Region: DURBA	N WEST			
12.1	MPUMALANGA	TAXI RANK TO EMALANGENI			
	SHEZI STREET, TO P385. PICK A	PICK UP PASSENGERS, RIGHT TO MEYIWA STREET, LEFT	TO SHEZ OP, RIGH	ERS, RIGHT TO MEYIWA ROAD, PICK UP PASSENGERS, LEFT TO MAIN ROAD, PICK AND DROP PASSENGERS, RIGHT TO 74085IGHT T TO LUBEX ROAD, PICK AND DROP, RIGHT TO SIBISI ROAD, PICK FAXI RANK(KWAMCOYI).	
12.2	MPUMALANGA	TAXI RANK TO HILLCREST			
	RIGHT TO MEYI AND DROP PAS TO P385, PICK U RIGHT TO OLD I	WA ROAD, PICK AND DROP PASSENGERS, LEFT TO SHEZI SENGERS, LEFT TO SHEZI STREET, PICK AND DROP PASS JP PASSENGERS, JOIN N3 (NO PICKING UP OF PASSENGEF	STREET, ENGERS, RS), LEFT	ASSENGERS, RIGHT TO MEYIWA ROAD, PICK UP PASSENGERS, PICK AND DROP PASSENGERS, RIGHT TO MEYIWA STREET, PICK RIGHT TO 74085 STREET, PICK AND DROP PASSENGERS, RIGHT TO M13, OFF-RAMP AND TURN LEFT KASSIER ROAD ROAD(M46), INANDA ROAD, DROP OFF PASSENGERS, TURN RIGHT TO	
12.3	MPUMALANGA	TAXI RANK TO MPUMALANGA MALL			
	SHEZI MAIN RO		UP PASS	ERS, RIGHT TO MEYIWA ROAD, PICK UP PASSENGERS, LEFT TO ENGERS, RIGHT TO KUNENE STREET, PICK UP PASSENGERS, NGA TAXI RANK (KWAMCOYI)	
12.4	MPUMALANGA	TAXI RANK TO MLABA VILLAGE			
	UP PASSENGER	RS, RIGHT TO 74095 STREET, PICK AND DROP PASSENGER	S, CROSS	ERS, RIGHT TO MEYIWA ROAD, PICK UP TO SHEZI STREET, PICK 5 P385 HEADING MLABA VILLAGE MAIN ROAD, PICK AND DROP TAXI RANK ON THE SAME ROUTE TO MPUMALANGA TAXI RANK	
12.5	22065K22065K0	0052050 - CHARTER SERVICE.			
			ONLY.N	O PICKING UP OR SETTING DOWN OF PASSENGERS EN ROUTE.	
12.6	22065K2206LS00052048 - MPUMALANGA TAXI RANK TO DURBAN. FROM MPUMALANGA TAXI RANK ON MEYIWA MAIN ROAD, TURN LEFT 2011 STREET, TURN RIGHT 74095 STREET, TURN RIGHT P385, TURN RIGHT N3, PASS MARRIANHILL TOLL PLAZA, OR N3, LEFT M13, LEFT OLD MAIN ROAD PINETOWN, RIGHT STAPLETON ROAD, LEFT M13, LEFT N3, TURN LEFT INTO BEREA ROAD NORTH, RIGHT INTO BEREA ROAD, INTO WEST STREET, LEFT TURN RUSSELL STREET AND RANK AT THE INTERSECTION OF RUSSELL STREET AND PINE STREET.				
	ALTERNATIVE F	ROUTE.			
	TURN SMITH ST		ANK AS	IGHT INTO GREY STREET, BECOMING BROAD STREET, RIGHT ABOVE, RETURN TRIP – FROM RANK AT THE INTERSECTION OF IE ROUTE AS THE FORWARD TRIP.	
12.7	22065K2206R40	0052047 - MPUMALANGA TO WESTMEAD.			
	PASS MARIANH	ILL TOLL PLAZA, LEFT RICHMOND ROAD, LEFT WESTMEAD	ROAD, L	, TURN RIGHT 74095 STREET, TURN RIGHT P385, TURN RIGHT N3, EFT ALEXANDER ROAD, RIGHT TRAFFORD ROAD, LEFT RICHMOND AND RETURN BACK ON THE SAME ROUTE TO ALL UNITS WITHIN	
12.8	22065P22019O1	0052040 - MPUMALANGA TAXI RANK TO MATATIELE.			
	PIETERMARITZ	M MPUMALANGA TAXI RANK, TURN RIGHT TO MEYIWA ROA BURG, AND TURN OFF TO R56 UMLAAS ROAD. OND, IXOPO, UMZIMKHULU, KOSTAD TO OFFLOAD MATATII		LEFT TO GEORGEDALE ROAD, JOIN R103, N3 TO KET STREET, STATION ROAD, INTO MATATIELE TAXI RANK.	
		OM MATATIELE TAXI RANK, STATION ROAD, MARKET ROAI S ROAD, CAMPERDOWN, CATO RIDGE GEORGEDALE TO N			
12.9		0052039 - MPUMALANGA TAXI RANK TO ESTCOURT.			
	INBOUND: FROM		N ROAD, (GEORGEDALE ROAD, JOIN R103,N3, OFF RAMP ESTCOURT,	
	OUTBOUND: FROM ESTCOURT TAXI RANK – ALEXANDRA STREET – HARDING STREET TO R103, JOIN N3 DURBAN, MPUMALANGA, INCHANGA, CATO RIDGE, OFF RANK JOIN R103, TURN RIGHT GEORGEDALE ROAD – MEYIWA MAIN ROAD TO MPUMALANGA TOWNSHIP (ALL SECTIONS AND EMALANGENI).				

		transport	GAZETTE
4		Department:	LGKZNG18-2020-DEC
		Transport	REGION: ALL
	SAURE SAURE	Province of KwaZulu-Nata	
12.10		052033 - MPUMALANGA – CAMPERDO	OWN.
	INBOUND: FROM ROUTE: P385, N3		SQUARE TO CAMPERDOWN TAXI RANK – ADJACENT TO CAMPERDOWN STATION (KPC 0021).
	ROUTE: VR PLAN	NK SQUARE, SHEPSTONE, BISHOP, F	
12.11	22065P22065P00	052035 - MPUMALANGA TAXI RANK T	TO UMLAAS ROAD.
	P385, TURN LEF		IGHT TO MEYIWA MAIN ROAD, TURN LEFT 2011 STREET, TURN RIGHT 74095 STREET, TURN LEFT
		, ,	
	MEYIWA MAIN R	OAD.	ALANGA / INCHANGA / CATO RIDGE OFF-RAMP – JOIN R103, TURN RIGHT GEORGEDALE ROAD,
12.12		052043 - MPUMALANGA TO HAMMER	
	TURN KELY RÓA		VA MAIN ROAD, TURN LEFT 2011 STREET, TURN RIGHT 74095 STREET, TURN RIGHT P385, RIGHT ANGENI INDUSTRIES AND RETURN BACK ON THE SAME ROUTE TO ALL UNITS WITHIN
12.13	22065P22065Q00	0052034 - MPUMALANGA TAXI RANK 1	TO CATO RIDGE AND ABBATOIR.
			AD, TURN LEFT 2011 STREET, TURN RIGHT 74095 STREET, TURN LEFT P385 BECOMING R103/P1- D RIDGE ABBATTOIR TAXI RANK AND RETURN BACK ON THE SAME ROUTE.
12.14	22065P22068T10	052032 - MPUMALANGA - PIETERMAR	RITZBURG (VIA CHURCH STREET).
			JMLAAS ROAD) INTERCHANGE, N3, MARKET ROAD INTERCHANGE, N3, BHAMBATHA (GREYTOWN), OOM / RETIEF TAXI TERMINAL (KPC0013).
		DM BOOM / TAXI TERMINAL (KPC0013 IANGE, N3, P385.	3), BOOM STREET, MASUKWANA STREET (EAST), ECHO ROAD, ORTHMANN, N3, N3/P338 (UMLAAS
	ALTERNATIVE -	INBOUND	
			JARE (CAMPERDOWN TAXI RANK KPX0021, VR PLANK SQUARE, SHEPSTONE, BISHOP, P418, N3 / IOAD INTERCHANGE, N3, BHAMBATHA (GREYTOWN), CHURCH STREET, MASUKWANA (EAST),
	(B) P385, N3, P41 P338 (UMLAAS R		IARE (CAMPERDOWN TAXI RANK KPX 0021), VR PLANK SQUARE, SHEPSTONE, BISHOP, P418, N3 / ROAD INTERCHANGE, N3, ARMITAGE, CHATTERTON, BOSHOFF, BOOM STREET, RETIEF STREET, ET.
	ALTERNATIVE -	OUTBOUND,	
		ET, MASUKWANA (EAST), ECHO, ORT STONE, BISHOP, P418, N3, P385.	HMANN, N3, N3 / P338 (UMLAAS ROAD) INTERCHANGE, P418, CHURCH STREET, VR PLANK
		ROAD, OFF-RAMP TO MARKET ROAI LONG THIS SECTION OF THE ROUTE	D, ON-RAMP, ONLY OFFLOADING OF PASSENGERS IS PERMITTED. THE LOADING OF IS NOT PERMITTED.
12.15	22065P2206RK00	0052046 - MPUMALANGA TAXI RANK	TO PINETOWN.
	N3, LEFT M13, P/	ASS EVERTON, MAYTIME STORES, K	N ROAD, TURN LEFT 2011 STREET, TURN RIGHT 74095 STREET, TURN RIGHT P385, TURN RIGHT LOOF, LEFT TURN OLD MAIN ROAD, RIGHT ANDERSON ROAD, LEFT TURN STANFIELD LANE, ACK ON THE SAME ROUTE TO ALL UNITS WITHIN MPUMALANGA.

2		transportDepartment:TransportProvince of KwaZulu-Natal		GAZETTE LGKZNG18-2020-DEC REGION: ALL	
1)	Application Num	ber: APP0126030	2)	Gazette Number: LGKZNG18-2020-DEC	
3)	Applicant: KW G ID NO. 73041153 Association: SIC		4)	Applicant Address: 2A JAN ROS CRESCENT FAIRBREEZ TONGAAT 4399	
5)	Existing Licence ID NO. NOT APP	Holder: NOT APPLICABLE	6)	Existing Licence Holder Address: NOT APPLICABLE	
7) 9) 11)	Type of applicat Vehicle Type: M Region: ILEMBE		8) 10)	Operating Licence Number: NOTAVAILABLE 1 X 15 (SEATED) + 0 (STANDING)	
12.1	TONGAAT TAXI F	047549 - TONGAAT AT EMPANGENI 3ANK TO EMPANGENI 3ANK ON MARKET LANE TURN LEFT INTO R10 3ENI TAXI RANK NEAR BOXER SUPERMARKE		GINGINDLOVU PASS FELIXTON TO R34 TURN LEFT AND PROCE G THE SAME ROUTE.	
12.2	FROM TONGAAT QINISANI HIGH S THE SAME ROUT	CHOOL PROCEED INTO CROSS THE BRIDGE E.		NOODSBURG ROAD R614,TURN RIGHT INTO KWAMAZIBUKO, F ROCEED TO KWA-MAPHUMULO TAXI RANK AND RETURN ALON	
12.3	FROM TONGAAT CHURCH STREE (M80) TO PIETEF	T OFF- RAMP INTO PIETERMARITZBURG ALO MARITZ STREET TAXI RANK, LEFT INTO CHU	NG CHURCH STREET	02)INTO M41 TURN SOUTH ON THE N2 TURN WEST ON N3 TAKI RIGHT INTO EAST STREET, LEFT INTO PIETERMARITZ STREET ETURN ALONG THE SAME ROUTE.	
12.4	FROM TAXI RAN	047528 - BHAMSHELA TO TONGAAT K TO R614,PASS NSUZE POLICE STATION PIC GHT INTO R102 PROCEED TO TONGAAT WITH	KING UP AND DROPPI 1 MAIN ROAD, TURN RI	ING OFF, PASS QINISANI SCHOOL UP TO FAIRBREEZE IGHT INTO MARKET LANE TO TONGAAT TAXI RANK.	
12.5	FROM TONGAAT	TREET AND PROCEED TO STANGER TAXI RAI		TURN LEFT INTO CHIEF ALBERT LUTHULI STREET, TURN RIGHT SHOPPING CENTRE AND FROM STANGER TO TONGAAT TAXI R	
12.6	2202H12202H100047534 - TONGAAT TO WEWE FROM TONGAAT TAXI RANK ON MARKET LANE TURN LEFT TO R102 MAIN ROAD, TURN LEFT AT NOORDSBURG ROAD,R614,PASS NEWTOWN, SBHUDU, FLYING LOTUS DEPOT, MAZIBUKO, MARY GREY, MSENGENI TO WEWE TAXI RANK, RETURN TO TONGAAT TAXI RANK ALONG THE SAME ROUTE.				
12.7	FROM TONGAAT BOYD HIGHWAY DRIEFONTEIN TA	(M4) TURN RIGHT INTO BALLITO DRIVE (M4),I	LEFT INTO COMPENSA DAD RIGHT INTO HAWK	2 TURN LEFT ONTO WATSON HIGHWAY (M43) TURN LEFT ON L ATION BEACH ROAD TO DRIEFONTEIN TAXI RANK .FROM KINS ROAD BALLITO DRIVE (M4) ACROSS N2 LEFT INTO R102 TO	
12.8	FROM TONGAAT	047541 - TONGAAT TO LA MERCY TAXI RANK ON MARKET LANE TURN LEFT AT N AVENUE, LEFT AT SOUTH BEACH ROAD TC		IGHT AT WATSON HIGHWAY (M43)RIGHT AT GENAZZANO ROAE RETURN ALONG THE SAME ROUTE.	
12.9	FROM TONGAAT	047543 - TONGAAT CBD TO BHAMSHELA TO BHAMSHELA IE TURN LEFT AT ROBOT TO R102 MAIN ROAI	D TURN LEFT R614 TAK	KE NOORDSBURG ROAD AND PROCEED TO BHAMSHELA TAXI	
12.10	FROM TONGAAT	047544 - TONGAAT TO CHIBINI TAXI RANK ON MARKET LANE TURN LEFT IN HT PASS DEDA SCHOOL AND PROCEED TO T	TO R102 MAIN ROAD T HE CHIBINI TAXI RANK	TURN LEFT INTO NOODSBURG ROAD (R614),PASS BHAMSHELA A AND RETURN ALONG THE SAME ROUTE.	
12.11	FROM CHIBINI T			S BHAMSHELA PASS NSUZE POLICE STATION PASS KWAMAZIBI NGAAT TAXI RANK AND RETURN ALONG THE SAME ROUTE.	
12.12	FROM BHAMSHE	047554 - BHAMSHELA TO KWA-MAPHUMULO LA TAXI RANK ROAD R614 PASS NSUZE POLI JRN TOWARDS KWA-MAPHUMULO TAXI.	ICE STATION LEFT TUP	RN TO QINISANI SCHOOL CROSS THE BRIDGE TO UMVOTI T	
12.13	2202H12202H100	047555 - CHARTER SERVICE :	VINCE OF KWAZULU-N	NATAL ONLY. NO PICKING UP OR SETTING DOWN OF PASSENG	
12.14	EN ROUTE. 2202H12202H100	047556 - BHAMSHELA TO DALTON D PASS GLENSIDE FAWN LEAS STRAIGHT TC		AND RETURN ALONG THE SAME ROUTE. RANK RETURN ALONG	
12.15	2202H12202H100 1.PASSENGERS 2. ENTRY OR RA MUST BE SUPPL 3. WITHOUT HAV ACT22 OF 2000 T SUPPLIED TO TH	047559 - CONDITIONS MAY BE PICKED UP AND/ OR SET DOWN ONL NKING ON PRIVATE PROPERTY IS NOT PERM IED TO THE BOARD. ING ENTERED INTO AN AGREEMENT WITH O 'HE PICKING UP OR SETTING DOWN OF PASS IE BOARD.	NITTED WITHOUT THE N THER OPERATORS ON SENGERS ON SUCH RO	XI RANKS OR TAXI STOPS, WHICH SHALL EXCLUDE BUS STOP WRITTEN PERMISSION OF THE LANDLORD, A COPY OF WHICH N A COMMON ROUTE AS CONTEMPLATED BY SECTION 88(2)(B) DUTE IS NOT PERMITTED. A COPY OF SUCH AGREEMENT MUS BE ACCOMMODATED IN THE DEMARCATED AREA MAY OCCUPY	
12.16	RANK. EXCESS 2202H12202H100 FROM TONGAAT	/EHICLES MUST HOLD ELSEWHERE. 1047562 - TONGAAT TO UMVOTI TAXI RANK ON MARKET LANE TURN LEFT IN	TO R102 MAIN ROAD T	FURN LEFT NOODSBURG ROAD R614 TURN RIGHT KWAMAZIBU	
12.17	PASS QINISANI HIGH SCHOOL STRAIGHT AND CROSS THE BRIDGE PROCEED TO UMVOTI TAXI RANK RETURN ALONG THE SAME ROUTE. 2202H12202IL00047542 - TONGAAT CBD TO BELVERDERE FROM TONGAAT TAXI RANK TO BELVEDERE				



		transport Department: Transport Province of KwaZulu-Natal			GAZETTE LGKZNG18-2020-DEC REGION: ALL
1)	Application Num	ber: APP0126031		2)	Gazette Number: LGKZNG18-2020-DEC
3)	Applicant: L26 ID NO. 2019/2392 Association: NO			4)	Applicant Address: 29039 PO BOX MAYDEN WHARF DURBAN 4001
5)	Existing Licence CC T/A BOSSS ID NO. 2002/0178	Holder: L26 TRADERS CC T/A BOSSS L2 349/23	6 TRADERS	6)	Existing Licence Holder Address: 29039 PO BOX MAYDEN WHARF DURBAN 4052
7)	Type of applicati	on: NORMAL TRANSFER AND CONVERS	ION	8)	Operating Licence Number: 1301361
9)	Vehicle Type: O	THER		10)	1 X 6 (SEATED) + 0 (STANDING)
11)	Region: DURBAN	NCENTRAL			
12.1	 KZPRERC2802665 - SHIPS CREW AND THEIR PERSONAL EFFECTS FROM PRE-ARRANGED PICK UP POINTS WITHIN THE METROPOLITAN AREA OF ETHEKWINI TO POINTS WITHIN THE METROPOLITAN AREA OF ETHEKWINI AND RETURN. SHIPS CREW AND THEIR PERSONAL EFFECTS: FROM POINTS WITHIN THE RICHARDS BAY HARBOUR TO POINTS WITHIN THE METROPOLITAN AREA OF ETHEKWINI AND / OR TO KING SHAKA INTERNATIONAL AIRPORT AND RETURN. 				

		transport Department: Transport Province of KwaZulu-Natal		GAZETTE LGKZNG18-2020-DEC REGION: ALL
1)	Application Num	iber: APP0126036	2)	Gazette Number: LGKZNG18-2020-DEC
3)	Applicant: DL26 ID NO. 2019/2392 Association: NO		4)	Applicant Address: 29039 P O BOX MAYDEN WHART DURBAN 4001
5)	Existing Licence CC T/A BOSSS ID NO. 2002/0178	e Holder: L26 TRADERS CC T/A BOSSS L26 TRADERS 349/23	6)	Existing Licence Holder Address: 10 KOBE ROAD BAYHEAD DURBAN 4052
7)	Type of applicati	ion: NORMAL TRANSFER AND CONVERSION	8)	Operating Licence Number: 1301359
9)	Vehicle Type: MI	NIBUS	10)	1 X 13 (SEATED) + 0 (STANDING)
11)	Region: DURBAN	N CENTRAL		
12.1	FROM PRE-ARRA ETHEKWINI AND SHIPS CREW AN		RICHARE	EKWINI TO POINTS WITHIN THE METROPOLITAN AREA OF DS BAY HARBOUR TO POINTS WITHIN THE METROPOLITAN AREA

		transport Department: Transport Province of KwaZulu-Natal		GAZETTE LGKZNG18-2020-DEC REGION: ALL	
1)	Application Num	ber: APP0126041	2)	Gazette Number: LGKZNG18-2020-DEC	
-,	Applicant: L26 ID NO. 2019/2392 Association: NO		4)	Applicant Address: 29039 P O BOX MAYDEN WHARF DURBAN 4001	
- /	Existing Licence CC T/A BOSSS ID NO. 2002/0178	Holder: L26 TRADERS CC T/A BOSSS L26 TRADERS	6)	Existing Licence Holder Address: 10 KOBE ROAD BAYHEAD DURBAN 4001	
7)	Type of application	on: NORMAL TRANSFER AND CONVERSION	8)	Operating Licence Number: 1274420	
9)	Vehicle Type: O	THER	10)	1 X 6 (SEATED) + 0 (STANDING)	
11)	Region: DURBA	N CENTRAL			
12.1	KZPRERC2829615 - SHIPS CREW AND THEIR PERSONAL EFFECTS: FROM PRE ARRANGED PICK UP POINT WITHIN THE METROPOLITAN AREA OF ETHEKWINI TO POINTS WITHIN THE METROPOLITAN AREA OF ETHEKWINI AND RETURN.				
12.2	FROM POINTS W	4 - SHIPS CREW AND THEIR PERSONAL EFFECTS: ITHIN THE RICHARDS BAY HARBOR TO POINTS WITHIN THE AIRPORT AND RETURN	METRO	DPOLITAN AREA OF ETHEKWINI AND/OR TO KING SHAKA	

		transport		GAZETTE		
9		Department:		LGKZNG18-2020-DEC		
4		Transport Province of KwaZulu-Natal		REGION: ALL		
1)	Application Num	nber: APP0126072	2)	Gazette Number: LGKZNG18-2020-DEC		
3)	Applicant: PC S ID NO. 80103053 Association: FC		4)	Applicant Address: P O BOX 22709 ISIPINGO 4110		
5)	Existing Licence ID NO. NOT APP	e Holder: NOT APPLICABLE PLICABLE	6)	Existing Licence Holder Address: NOT APPLICABLE		
7)	Type of applicat	tion: NEW OPERATING LICENCE	8)	Operating Licence Number: NOTAVAILABLE		
9)	Vehicle Type: M	IINIBUS	10)	1 X 15 (SEATED) + 0 (STANDING)		
11)	Region: NINGIZ	MU 1				
12.1	2206PT21004R0	0051023 - FOLWENI TO DURBAN				
	NATHANIEN HP RIGHT R102/PR0	SCHOOL, TURN RIGHT R603, LEFT M35, LEFT OLD MAIN ROA	D, INTC	DRE, ZAMAKAHLE STORE, CHARLES SABLEO HIGH SCHOOL, D JEFFELS ROAD, INTO WILCOX ROAD, PASS TRADE CENTRE, T WARWICK AVENUE, INTO UNIVERSITY AVENUE AND PROCEED		
	RETURN TRIP.					
	PARK STREET, I LEFT WILCOX R		S DURB/	F SYRINGA ROAD, LEFT BEREA ROAD, INTO WEST STREET, RIGHT AN INTERNATIONAL AIRPORT, TURN RIGHT PROSPECTON ROAD, HIP, AFTER MBHOKODWENI BRIDGE, PICK AND DROP OFF		
12.2	2206PT2202JB00	0051019 - 2. FOLWENI TO JACOBS.				
	JEFFELS ROAD, INTERNATIONAL ROAD, RIGHT LE INTO TEAKWOO	INTO WILCOX ROAD, PASS TRADE CENTRE, TURN RIGHT TO _ AIRPORT, LEFT INTO INKOSI ALBERT LUTHULI HIGHWAY, T ERWICK ROAD, LEFT CHAMBERLAIN ROAD, LEFT BLUFF ROA DO ROAD, INTO JACOBS ROAD, TURN AROUND AT THE M4 IN 14 / INKOSI ALBERT LUTHULI HIGHWAY, LEFT N2, RIGHT PRC	D PROS URN OF D, TUR TERCH/	F MEREWENT, RIGHT DURANTA ROAD, TURN LEFT LANSDOWNE		
12.3	2206PT2206MF0	0051020 - 3. FOLWENI TO PROSPECTON.				
	ROAD, TURN RIG	OVED TAXI RANK IN FOLWENI, PROCEED ALONG NDABEZITI GHT JEFFELS ROAD, INTO JOYNER ROAD, PASS TOYOTA CO D MAIN ROAD, RIGHT JADWAT STREET, TO AN APPROVED R	MPANY	D, TURN RIGHT M35, PROCEED ALONG M35, LEFT INTO OLD MAIN , TURN LEFT TO THE AVENUE EAST, TURN RIGHT PROSPECTON ISIPINGO.		
12.4	2206PT2209WC00051018 - FOLWENI TO ISIPINGO FROM ISIPINGO RANK ON JADWAT STREET, RIGHT OLD MAIN ROAD, TURN RIGHT TO M35, PROCEED TOWARDS MALUKAZI TOWNSHIP. AFTER PASSING MBHOKODWENI BRIDGE, DROPPING AND PICKING OF PASSENGERS GOING TO FOLWENI, PASSING EMATSHENI AMHLOPHE, NSIMBINI, POLICE STATION, NKONKA RESERVE, DODOZA RESERVE, FOLWENI GARAGE, FOLWENI POLICE STATION, TURN LEFT NDABEZITHA ROAD, INTO FOLWENI TAXI RANK AND RETURN BACK ON THE SAME ROUTE.					
12.5	2206PT2209WC0	00051021 - 4. FOLWENI TO WINKELSPRUIT.				
	ROAD, TURN RIG AMANZIMTOTI, V	GHT INTO KINGSWAY, OVER MBHOKODWENI BRIDGE, PASS	ATHLÓI LSPRUI	LEFT OLD MAIN ROAD, TURN RIGHT JEFFELS ROAD, INTO JOYNER NE PARK, KINGSWAY HOSPITAL, PROCEED ALONG R102, PASS T TESTING CENTRE, ALONG R102, BECOMING KINGSWAY, INTO		
12.6	2206PT2209WC0	00051022 - 5. GOLOKODO RESERVE TO ISIPINGO				
	FROM ISIPINGO TAXI RANK ON JADWAT STREET, TURN RIGHT OLD MAIN ROAD, TURN RIGHT M35, PASSING MALUKAZI TOWNSHIP, PROCEED ALONG M35, PASSING AMATSHE AMHLOPHE RESERVE, NKONKA RESERVE, NSIMBINI POLICE STATION, TURN LEFT GOLOKODO HIGHWAY, PASS GOLOKODO SCHOOL, TURN LEFT INTO ENHLE HIGH SCHOOL, TURN AROUND AT ANGLICAN CHURCH, RETURN TO ISIPINGO RANK ON THE SAME ROUTE.					

		transport Department: Transport Province of KwaZulu-Natal		GAZETTE LGKZNG18-2020-DEC REGION: ALL	
1)	Application Nun	nber: APP0126074	2)	Gazette Number: LGKZNG18-2020-DEC	
3)	Applicant: SA G ID NO. 86121854	UMEDE	4)	Applicant Address: 40620 EMPHUSHENI RESERVE ISIPINGO 4110	
5)	Existing Licence ID NO. NOT APP	e Holder: NOT APPLICABLE PLICABLE	6)	Existing Licence Holder Address: NOT APPLICABLE	
7)	Type of applicat	tion: NEW OPERATING LICENCE	8)	Operating Licence Number: NOTAVAILABLE	
9)	Vehicle Type: M	INIBUS	10)	1 X 14 (SEATED) + 0 (STANDING)	
11)	Region: NINGIZI	MU 1			
12.1	2206PT21004R00	0051023 - FOLWENI TO DURBAN			
	STARTING POINT ON D994, PASSING DEPARTMENT OF AGRICULTURE, NJAPHA STORE, ZAMAKAHLE STORE, CHARLES SABLEO HIGH SCHOOL, NATHANIEN HP SCHOOL, TURN RIGHT R603, LEFT M35, LEFT OLD MAIN ROAD, INTO JEFFELS ROAD, INTO WILCOX ROAD, PASS TRADE CENTRE, RIGHT R102/PROSPECTO ROAD, LEFT N2, LEFT INTO M4, LEFT MOORE ROAD, RIGHT WARWICK AVENUE, INTO UNIVERSITY AVENUE AND PROCEED TO THE UNIVERSITY CAR PARK RANK.				
	PARK STREET, I LEFT WILCOX R	ITY AVENUE, TURN RIGHT LANCERS ROAD, LEFT WILLS ROA NTO M4 / INKOSI ALBERT LUTHULI HIGHWAY, LEFT N2, PASS OAD, INTO JEFFELS ROAD, RIGHT M35, PASSING MALUKAZI LEFT NDABEZITHA ROAD AND RANK AT FOLWENI TAXI RANK	S DURB	T SYRINGA ROAD, LEFT BEREA ROAD, INTO WEST STREET, RIGHT NI INTERNATIONAL AIRPORT, TURN RIGHT PROSPECTON ROAD, HIP, AFTER MBHOKODWENI BRIDGE, PICK AND DROP OFF	
12.2	2206PT2202JB00	0051019 - 2. FOLWENI TO JACOBS.			
	FROM FOLWENI TAXI RANK ON NDABEZITHA ROAD, PROCEED ALONG NDABEZITHA ROAD, TURN RIGHT M35, TURN LEFT TO OLD MAIN ROAD, INTO JEFFELS ROAD, INTO WILCOX ROAD, PASS TRADE CENTRE, TURN RIGHT TO PROSPECTON ROAD, TURN LEFT INTO N2, PASS DURBAN INTERNATIONAL AIRPORT, LEFT INTO INKOSI ALBERT LUTHULI HIGHWAY, TURN OFF MEREWENT, RIGHT DURANTA ROAD, TURN LEFT LANSDOWNE ROAD, RIGHT LERWICK ROAD, LEFT CHAMBERLAIN ROAD, LEFT BLUFF ROAD, TURN RIGHT BLAFOUR ROAD, PROCED STRAIGHT THEN TURN LEFT INTO TEAKWOOD ROAD, INTO JACOBS ROAD, TURN AROUND AT THE M4 INTERCHANGE, BACK ALONG BALFOUR ROAD, RIGHT INTO QUALITY STREET, LEFT M4 / INKOSI ALBERT LUTHULI HIGHWAY, LEFT N2, RIGHT PROSPECTON ROAD, LEFT OLD MAIN ROAD, RIGHT TO JADWAT STREET, INTO ISIPINGO TAXI RANK.				
12.3	2206PT2206MF0	0051020 - 3. FOLWENI TO PROSPECTON.			
	ROAD, TURN RIC		MPANY	D, TURN RIGHT M35, PROCEED ALONG M35, LEFT INTO OLD MAIN 7, TURN LEFT TO THE AVENUE EAST, TURN RIGHT PROSPECTON ISIPINGO.	
12.4	2206PT2209WC00051018 - FOLWENI TO ISIPINGO FROM ISIPINGO RANK ON JADWAT STREET, RIGHT OLD MAIN ROAD, TURN RIGHT TO M35, PROCEED TOWARDS MALUKAZI TOWNSHIP. AFTER PASSING MBHOKODWENI BRIDGE, DROPPING AND PICKING OF PASSENGERS GOING TO FOLWENI, PASSING EMATSHENI AMHLOPHE, NSIMBINI, POLICE STATION, NKONKA RESERVE, DODOZA RESERVE, FOLWENI GARAGE, FOLWENI POLICE STATION, TURN LEFT NDABEZITHA ROAD, INTO FOLWENI TAXI RANK AND RETURN BACK ON THE SAME ROUTE.				
12.5	2206PT2209WC00051021 - 4. FOLWENI TO WINKELSPRUIT. FROM FOLWENI TAXI RANK, PROCEED ALONG NDABEZITHA ROAD, RIGHT TO M35, LEFT OLD MAIN ROAD, TURN RIGHT JEFFELS ROAD, INTO JOYNER ROAD, TURN RIGHT INTO KINGSWAY, OVER MBHOKODWENI BRIDGE, PASS ATHLONE PARK, KINGSWAY HOSPITAL, PROCEED ALONG R102, PASS AMANZIMTOTI, WARNER BEACH, DOONSIDE, TURN AROUND AT THE WINKELSPRUIT TESTING CENTRE, ALONG R102, BECOMING KINGSWAY, INTO PROSPECTON ROAD, LEFT OLD MAIN ROAD, RIGHT JADWAT STREET INTO RANK.				
12.6	2206PT2209WC0	00051022 - 5. GOLOKODO RESERVE TO ISIPINGO			
	FROM ISIPINGO TAXI RANK ON JADWAT STREET, TURN RIGHT OLD MAIN ROAD, TURN RIGHT M35, PASSING MALUKAZI TOWNSHIP, PROCEED ALONG M35, PASSING AMATSHE AMHLOPHE RESERVE, NKONKA RESERVE, NSIMBINI POLICE STATION, TURN LEFT GOLOKODO HIGHWAY, PASS GOLOKODO SCHOOL, TURN LEFT INTO ENHLE HIGH SCHOOL, TURN AROUND AT ANGLICAN CHURCH, RETURN TO ISIPINGO RANK ON THE SAME ROUTE.				

	transport Department: Transport Province of KwaZulu-Natal		GAZETTE LGKZNG18-2020-DEC REGION: ALL			
1)	Application Number: APP0126076	2)	Gazette Number: LGKZNG18-2020-DEC			
3)	Applicant: PC SHWABEDE ID NO. 8010305348089 Association: FOLWENI TAXI ASSOCIATION	4)	Applicant Address: P O BOX 22709 ISIPINGO 4110			
5)	Existing Licence Holder: NOT APPLICABLE ID NO. NOT APPLICABLE	6)	Existing Licence Holder Address: NOT APPLICABLE			
7)	Type of application: NEW OPERATING LICENCE	8)	Operating Licence Number: NOTAVAILABLE			
9)	Vehicle Type: MINIBUS	10)	1 X 15 (SEATED) + 0 (STANDING)			
11)	Region: NINGIZMU 1	-				
12.1	2206PT21004R00051023 - FOLWENI TO DURBAN					
	STARTING POINT ON D994, PASSING DEPARTMENT OF AGRICULTURE, NJAPHA STORE, ZAMAKAHLE STORE, CHARLES SABLEO HIGH SCHOOL, NATHANIEN HP SCHOOL, TURN RIGHT R603, LEFT M35, LEFT OLD MAIN ROAD, INTO JEFFELS ROAD, INTO WILCOX ROAD, PASS TRADE CENTRE, RIGHT R102/PROSPECTO ROAD, LEFT N2, LEFT INTO M4, LEFT MOORE ROAD, RIGHT WARWICK AVENUE, INTO UNIVERSITY AVENUE AND PROCEED TO THE UNIVERSITY CAR PARK RANK.					
	RETURN TRIP.					
FROM UNIVERSITY AVENUE, TURN RIGHT LANCERS ROAD, LEFT WILLS ROAD, LEFT SYRINGA ROAD, LEFT BEREA ROAD, INTO WEST STREE" PARK STREET, INTO M4 / INKOSI ALBERT LUTHULI HIGHWAY, LEFT N2, PASS DURBAN INTERNATIONAL AIRPORT, TURN RIGHT PROSPECTON LEFT WILCOX ROAD, INTO JEFFELS ROAD, RIGHT M35, PASSING MALUKAZI TOWNSHIP, AFTER MBHOKODWENI BRIDGE, PICK AND DROP OF PASSENGERS, LEFT NDABEZITHA ROAD AND RANK AT FOLWENI TAXI RANK.						
12.2	2206PT2202JB00051019 - 2. FOLWENI TO JACOBS.					
	FROM FOLWENI TAXI RANK ON NDABEZITHA ROAD, PROCEED ALO JEFFELS ROAD, INTO WILCOX ROAD, PASS TRADE CENTRE, TURN F INTERNATIONAL AIRPORT, LEFT INTO INKOSI ALBERT LUTHULI HIGI ROAD, RIGHT LERWICK ROAD, LEFT CHAMBERLAIN ROAD, LEFT BLI INTO TEAKWOOD ROAD, INTO JACOBS ROAD, TURN AROUND AT TH STREET, LEFT M4 / INKOSI ALBERT LUTHULI HIGHWAY, LEFT N2, RIC ISIPINGO TAXI RANK.	RIGHT TO PROS HWAY, TURN OF UFF ROAD, TURI IE M4 INTERCHA	PECTON ROAD, TURN LEFT INTO N2, PASS DURBAN F MEREWENT, RIGHT DURANTA ROAD, TURN LEFT LANSDOWNE N RIGHT BLAFOUR ROAD, PROCEED STRAIGHT THEN TURN LEFT NIGE, BACK ALONG BALFOUR ROAD, RIGHT INTO QUALITY			
12.3	2206PT2206MF00051020 - 3. FOLWENI TO PROSPECTON.					
	FROM AN APPROVED TAXI RANK IN FOLWENI, PROCEED ALONG NE ROAD, TURN RIGHT JEFFELS ROAD, INTO JOYNER ROAD, PASS TO' ROAD, LEFT OLD MAIN ROAD, RIGHT JADWAT STREET, TO AN APPR	YOTA COMPANY	, TURN LEFT TO THE AVENUE EAST, TURN RIGHT PROSPECTON			
12.4	2206PT2209WC00051018 - FOLWENI TO ISIPINGO FROM ISIPINGO RANK ON JADWAT STREET, RIGHT OLD MAIN ROAD, TURN RIGHT TO M35, PROCEED TOWARDS MALUKAZI TOWNSHIP. AFTER PASSING MBHOKODWENI BRIDGE, DROPPING AND PICKING OF PASSENGERS GOING TO FOLWENI, PASSING EMATSHENI AMHLOPHE, NSIMBINI, POLICE STATION, NKONKA RESERVE, DODOZA RESERVE, FOLWENI GARAGE, FOLWENI POLICE STATION, TURN LEFT NDABEZITHA ROAD, INTO FOLWENI TAXI RANK AND RETURN BACK ON THE SAME ROUTE.					
12.5	2206PT2209WC00051021 - 4. FOLWENI TO WINKELSPRUIT.					
	FROM FOLWENI TAXI RANK, PROCEED ALONG NDABEZITHA ROAD, ROAD, TURN RIGHT INTO KINGSWAY, OVER MBHOKODWENI BRIDG AMANZIMTOTI, WARNER BEACH, DOONSIDE, TURN AROUND AT THE PROSPECTON ROAD, LEFT OLD MAIN ROAD, RIGHT JADWAT STREE	E, PASS ATHLO E WINKELSPRUI	NE PARK, KINGSWAY HOSPITAL, PROCEED ALONG R102, PASS			
12.6	2206PT2209WC00051022 - 5. GOLOKODO RESERVE TO ISIPINGO					
	FROM ISIPINGO TAXI RANK ON JADWAT STREET, TURN RIGHT OLD M35, PASSING AMATSHE AMHLOPHE RESERVE, NKONKA RESERVE SCHOOL, TURN LEFT INTO ENHLE HIGH SCHOOL, TURN AROUND A	, NSIMBINI POLI	CE STATION, TURN LEFT GOLOKODO HIGHWAY, PASS GOLOKODO			

-	1000				
		transport		GAZETTE	
Q		Department:		LGKZNG18-2020-DEC	
		Transport			
	MANSURANCE SALVE	Province of KwaZulu-Natal		REGION: ALL	
1)	Application Nur	nber: APP0126077	2)	Gazette Number: LGKZNG18-2020-DEC	
3)	Applicant: PC S ID NO. 80103053 Association: FC		4)	Applicant Address: 6 GLENGARRY PLACE WSTVILLE PLACE DURBAN KWA-ZULU NATAL	
5)	Existing Licence ID NO. NOT APP	e Holder: NOT APPLICABLE PLICABLE	6)	3629 Existing Licence Holder Address: NOT APPLICABLE	
7)	Type of applicat	tion: NEW OPERATING LICENCE	8)	Operating Licence Number: NOTAVAILABLE	
9) 11)	Vehicle Type: M Region: NINGIZ		10)	1 X 15 (SEATED) + 0 (STANDING)	
, 12.1	2206PT21004R0	0051023 - FOLWENI TO DURBAN			-
	STARTING POINT ON D994, PASSING DEPARTMENT OF AGRICULTURE, NJAPHA STORE, ZAMAKAHLE STORE, CHARLES SABLEO HIGH SCHOOL, NATHANIEN HP SCHOOL, TURN RIGHT R603, LEFT M35, LEFT OLD MAIN ROAD, INTO JEFFELS ROAD, INTO WILCOX ROAD, PASS TRADE CENTRE, RIGHT R102/PROSPECTO ROAD, LEFT N2, LEFT INTO M4, LEFT MOORE ROAD, RIGHT WARWICK AVENUE, INTO UNIVERSITY AVENUE AND PROCEED TO THE UNIVERSITY CAR PARK RANK.				
	RETURN TRIP.				
	PARK STREET, I LEFT WILCOX R	INTO M4 / INKOSI ALBERT LUTHULI HIGHWAY. LEFT N2	, PASS DURBA UKAZI TOWNSI	T SYRINGA ROAD, LEFT BEREA ROAD, INTO WEST STREET, RIGHT AN INTERNATIONAL AIRPORT, TURN RIGHT PROSPECTON ROAD, HIP, AFTER MBHOKODWENI BRIDGE, PICK AND DROP OFF	
12.2	2206PT2202JB00	0051019 - 2. FOLWENI TO JACOBS.			
	FROM FOLWENI TAXI RANK ON NDABEZITHA ROAD, PROCEED ALONG NDABEZITHA ROAD, TURN RIGHT M35, TURN LEFT TO OLD MAIN ROAD, INTO JEFFELS ROAD, INTO WILCOX ROAD, PASS TRADE CENTRE, TURN RIGHT TO PROSPECTON ROAD, TURN LEFT INTO N2, PASS DURBAN INTERNATIONAL AIRPORT, LEFT INTO INKOSI ALBERT LUTHULI HIGHWAY, TURN OFF MEREWENT, RIGHT DURANTA ROAD, TURN LEFT ROAD, RIGHT LERWICK ROAD, LEFT CHAMBERLAIN ROAD, LEFT BLUFF ROAD, TURN RIGHT BLAFOUR ROAD, PROCEED STRAIGHT THEN TURN LEFT INTO TEAKWOOD ROAD, INTO JACOBS ROAD, TURN AROUND AT THE M4 INTERCHANGE, BACK ALONG BALFOUR ROAD, RIGHT INTO QUALITY STREET, LEFT M4 / INKOSI ALBERT LUTHULI HIGHWAY, LEFT N2, RIGHT PROSPECTON ROAD, LEFT OLD MAIN ROAD, RIGHT TO JADWAT STREET, INTO INTO MAIN ROAD, LEFT ANK.				
12.3	2206PT2206MF0	0051020 - 3. FOLWENI TO PROSPECTON.			
	FROM AN APPR ROAD, TURN RIC ROAD, LEFT OLI	OVED TAXI RANK IN FOLWENI, PROCEED ALONG NDAI GHT JEFFELS ROAD, INTO JOYNER ROAD, PASS TOYO D MAIN ROAD, RIGHT JADWAT STREET, TO AN APPRO'	BEZITHA ROAD DTA COMPANY VED RANK AT	D, TURN RIGHT M35, PROCEED ALONG M35, LEFT INTO OLD MAIN , TURN LEFT TO THE AVENUE EAST, TURN RIGHT PROSPECTON ISIPINGO.	
12.4	.4 2206PT2209WC00051018 - FOLWENI TO ISIPINGO FROM ISIPINGO RANK ON JADWAT STREET, RIGHT OLD MAIN ROAD, TURN RIGHT TO M35, PROCEED TOWARDS MALUKAZI TOWNSHIP. AFTER PASSING MBHOKODWENI BRIDGE, DROPPING AND PICKING OF PASSENGERS GOING TO FOLWENI, PASSING EMATSHENI AMHLOPHE, NSIMBINI, POLICE STATION, NKONKA RESERVE, DODOZA RESERVE, FOLWENI GARAGE, FOLWENI POLICE STATION, TURN LEFT NDABEZITHA ROAD, INTO FOLWENI TAXI RANK AND RETURN BACK ON THE SAME ROUTE.				
12.5	2206PT2209WC0	00051021 - 4. FOLWENI TO WINKELSPRUIT.			
	ROAD, TURN RIG AMANZIMTOTI, V	GHT INTO KINGSWAY, OVER MBHOKODWENI BRIDGE,	PASS ATHLON VINKELSPRUIT	LEFT OLD MAIN ROAD, TURN RIGHT JEFFELS ROAD, INTO JOYNEI NE PARK, KINGSWAY HOSPITAL, PROCEED ALONG R102, PASS T TESTING CENTRE, ALONG R102, BECOMING KINGSWAY, INTO	ł
12.6	2206PT2209WC0	00051022 - 5. GOLOKODO RESERVE TO ISIPINGO			
	FROM ISIPINGO TAXI RANK ON JADWAT STREET, TURN RIGHT OLD MAIN ROAD, TURN RIGHT M35, PASSING MALUKAZI TOWNSHIP, PROCEED ALONG M35, PASSING AMATSHE AMHLOPHE RESERVE, NKONKA RESERVE, NSIMBINI POLICE STATION, TURN LEFT GOLOKODO HIGHWAY, PASS GOLOKODO SCHOOL, TURN LEFT INTO ENHLE HIGH SCHOOL, TURN AROUND AT ANGLICAN CHURCH. RETURN TO ISIPINGO RANK ON THE SAME ROUTE.				

	transport Department: Transport Province of KwaZulu-Natal		GAZETTE LGKZNG18-2020-DEC REGION: ALL
1)	Application Number: APP0126110	2)	Gazette Number: LGKZNG18-2020-DEC
3)	Applicant: MM NTSHIZA ID NO. 7508185281081 Association: NOT AVAILABLE	4)	Applicant Address: 126 NELSON STREET RICHMOND
5)	Existing Licence Holder: NOT APPLICABLE ID NO. NOT APPLICABLE	6)	3780 Existing Licence Holder Address: NOT APPLICABLE
7)	Type of application: NEW OPERATING LICENCE	8)	Operating Licence Number: NOTAVAILABLE
9) 11)	Vehicle Type: MINIBUS Region: UMGUNGUNDLOVU	10)	1 X 15 (SEATED) + 0 (STANDING)
12.1	KZPRERC2829174 - FROM 126 NELSON STREET IN RICHMOND RETURN.	TO PRE- ARRANGED	PICK UP POINTS WITHIN THE PROVINCE OF KWAZULU NATAL AND

*	transport		GAZETTE		
2	Transport Province of KwaZulu-Natal		LGKZNG18-2020-DEC REGION: ALL		
1)	Application Number: APP0126124	2)	Gazette Number: LGKZNG18-2020-DEC		
3)	Application MALA ID NO. 5702165357084 Association: DURBAN LONG DISTANCE TAXI ASSOCIAT	4)	Applicant Address: SUITE 32, UMNGENI CENTRE 273 UMGENI ROAD DURBAN KWA-ZULU NATAL 4001		
5)	Existing Licence Holder: NOT APPLICABLE ID NO. NOT APPLICABLE	6)	Existing Licence Holder Address: NOT APPLICABLE		
7)	Type of application: NEW OPERATING LICENCE	8)	Operating Licence Number: NOTAVAILABLE		
9) 11)	Vehicle Type: MINIBUS Region: DURBAN CENTRAL	10)	1 X 15 (SEATED) + 0 (STANDING)		
12.1	21004R11008Z10049758 - DURBAN TO JOHANNESBURG FROM APPROVED TAXI RANK IN DURBAN TO WANDERERS S	TREET, JOHANNESBU	RG TO PARK CITY TAXI RANK NO. 2 DIRECT AND RETURN.		
	ROUTE: FROM CRABBE STREET / OSBORNE STREET TAXI RANK INTO FIRST AVENUE, EPSOME ROAD, UMGENI ROAD, LEOPOLD STREET, INTO AND ALONG N3 BY PASSING PIETERMARTIZBURG, HARRISMITH TO M2 WEST JOHANNESBURG, INTO AND ALONG HARROW ROAD, ANDERSON STREET, TROY STREET, PLAIN STREET, WANDERERS STREET, TO WANDERERS STREET TAXI RANK JOHANNESBURG AND RETURN.				
	RETURN TRIP.				
	ROUTE: FROM WANDERERS STREET TAXI RANK INTO PLAIN STREET, TROY STREET, ANDERSON STREET, INTO AND ALONG HARROW ROAD, INTO AND ALONG M2 EAST, INTO AND ALONG N3 PASSING HARRISMITH, AND PIETERMARITZBURG TO DURBAN, INTO OLD DUTCH ROAD, ALICE STREET, LEFT INTO ALBERT STREET, UMGENI ROAD INTO CRABBE STREET / OSBORNE STREET TAXI RANK.				
12.2	21004R21004R00049732 - DURBAN TO KRANSKOP FROM CARTWRIGHT FLATS TAXI RANK, INTO UMGENI ROAD TURN INTO ARGYLE ROAD AND JOIN M4 PROCEED TO N2 AT BALLITO, PROCEED ALONG N2 INTO AND ALONG R74 BY PASSING STANGER TO KRANSKOP, RIGHT INTO MAIN ROAD KRANSKOP TO KRANSKOP TAXI RANK AND RETURN.				
		TO UMGENI ROAD, RIC	G STANGER, INTO AND ALONG N2, JOIN M4 AT BALLITO, PROCEED GHT INTO LEOPOLD STREET, RIGHT INTO WARWICK AVENUE, RIGHT NK.		
12.3	21004R21004R00049746 - DURBAN TO MANGUZA FROM APPROVED TAXI RANKS IN DURBAN TO APPROVED TA	XI RANKS IN MANGUZ	A DIRECT AND RETURN.		
			OAD AND JOIN M4 PROCEED TO N2 AT BALLITO, INTO AND ALONG ONG R22 TO KWANGWANASE, INTO MAIN ROAD KWANGWANASE		
	RETURN				
		GYLE STREET, LEFT IN	AND ALONG R38 PASSING JOZINI, INTO AND ALONG N2, JOIN M4 AT ITO UMGENI ROAD, RIGHT INTO LEOPOLD STREET, RIGHT INTO ARTWRIGHT FLATS TAXI RANK.		
12.4	21004R21004R00049751 - DURBAN TO PONGOLA APPROVED TAXI RANKS IN DURBAN TO APPROVED TAXI RAN	NKS IN PONGOLA DIRE	ECT AND RETURN.		
	FROM CARTWRIGHT FLATS TAXI RANK, INTO UMGENI ROAD, PONGOLA, TURNING INTO PONGOLA TAXI RANK AND RETUR		JOIN M4 PROCEED TO N2 AT BALLITO, INTO AND ALONG N2 TO		
	RETURN				
	FROM PONGOLA TAXI RANK, INTO AND ALONG N2, JOIN M4 A UMGENI ROAD, RIGHT INTO LEOPOLD STREET, RIGHT INTO N CARTWRIGHT FLATS TAXI RANK.		ALONG M4 TO DURBAN, RIGHT INTO ARGYLE ROAD, LEFT INTO GHT INTO ALICE STREET LEFT INTO ALBERT STREET, INTO		
12.5	21004R21004R00049757 - DURBAN TO FICKSBURG FROM APPROVED TAXI RANK IN DURBAN TO APPROVED TAX FORWARD TRIP	(I RANK IN FICKSBURG	DIRECT AND RETURN		
		VIA FOURIESBERG, I	IGHT INTO AND ALONG LEOPOLD STREET INTO AND ALONG N3 TO NTO AND ALONG R26 TO FICKSBURG, INTO MC CABE STREET, INTO		
	RETURN TRIP.				
			CABE STREET INTO AND ALONG R26, INTO AND ALONG R711 VIA BAN, INTO OLD DUTCH ROAD, ALICE STREET, LEFT INTO ALBERT		
	ALTERNATIVELY: VIA PINETOWN ON RETURN TRIPS TO DURI FROM FICKSBURG TAXI RANKTO N3 INTO AND ALONG M13 M13, JOIN N3 AT PARADISE VALLEY INTO AND ALONG N3 TO CARTWRIGHT FLATS TAXI RANK. NO PASSENGERS TO BE PICKED UP IN PINETOWN.	TO PINETOWN INTO /	AND ALONG OLD MAIN ROAD RIGHT INTO CROMPTON STREET TO		
12.6	21004R21004R00049761 - CHARTER SERVICE: DURBAN TO POINTS WITHIN THE PROVINCE OF KZN ONLY. N	NO PICKING UP OR SE	TTING DOWN OF PASSENGERS EN ROUTE.		
•	•				

		transport	GAZETTE
200		Department:	
		Transport	
	AUGURANE SAME	Province of KwaZulu-Natal	REGION: ALL
12.7	FROM CRABBE		REET, INTO FIRST AVENUE / STAMFORDHILL ROAD INTO ARGYLE ROAD JOIN M4 AT MTUBATUBA, INTO AND ALONG R618 TO TAXI RANK AT HLABISA AND RETURN.
	ROAD, LEFT INT STREET, UMGE	TO UMGENI ROAD, RIGHT INTO LEOPOLD STI NI ROAD TO CRABBE STREET TAXI RANK.	D ALONG N2, JOIN M4 AT BALLITO, PROCEED ALONG M4 TO DURBAN, RIGHT INTO ARGYLE REET, RIGHT INTO WARWICK AVENUE, RIGHT INTO ALICE STREET, LEFT INTO ALBERT
12.8	21004R2100BF1	0049739 - DURBAN TO LADYSMITH/ EMNAMB	ITHI
	FROM CRABBE N3 AND PROCE AND RETURN.	STREET TAXI RANK, INTO OSBORNE STREE ED ALONG N3, FROM N3 ONTO R103 AT COL	T INTO FIRST AVENUE, JOIN EPSOME ROAD, UMGENI ROAD INTO LEOPOLD STREET, JOIN ENSO JOIN N11 INTO LADYSMITH AND TURN AT QUEEN STREET TO LADYSMITH TAXI RANK
	OLD DUTCH RO	AD, ALICE STREET, LEFT INTO ALBERT STRE	11, INTO AND ALONG R103, JOIN N3 AT COLENSO, INTO AND ALONG N3 TO DURBAN, INTO EET, UMGENI ROAD TO CRABBE STREET TAXI RANK.
12.9		10049742 - DURBAN TO MANDENI ED TAXI RANK IN DURBAN TO APPROVED TA ?.	XI RANK IN MANDINI DIRECT AND RETURN
	ALONG N2 UNT		NI ROAD TURN INTO ARGYLE ROAD AND JOIN M4 PROCEED TO N2 AT BALLITO, INTO AND . TO R102, INTO AND ALONG R102 TO R258 INTO MANDINI, INTO AND ALONG MAIN ROAD NK AND RETURN.
	RETURN TRIP.		
	ALONG R245, IN LEOPOLD STRE	ITO N2, JOIN M4 AT BALLITO, PROCEED ALOI ET, RIGHT INTO WARWICK AVENUE, RIGHT I	ROAD FROM AMATIKULU, INTO R258, INTO AND ALONG R102 VIA DARNALL INTO AND NG M4 TO DURBAN, RIGHT INTO ARGYLE ROAD, LEFT INTO UMGENI ROAD, RIGHT INTO NTO ALICE STREET, LEFT INTO ALBERT STREET TO CARTWRIGHT FLATS TAXI RANK.
12.10		0049737 - DURBAN TO NEWCASTLE	
	ALONG N3 AND		T, INTO FIRST AVENUE INTO EPSOME ROAD AND TURN INTO LEOPOLD STREET, INTO AND ALONG R103, INTO AND ALONG N11 TO NEWCASTLE, TURN INTO ALLEN STREET, INTO E TAXI RANK AND RETURN.
	R103, JOIN N3 A	T COLENSO, INTO AND ALONG N3 TO DURB	T, INTO KIRKLAND STREET, INTO ALLEN STREET, INTO AND ALONG N11, INTO AND ALONG AN, INTO OLD DUTCH ROAD, ALICE STREET
12.11			XI RANK IN STANGER DIRECT AND RE TURN
			NI ROAD TURN INTO ARGYLE ROAD AND JOIN M4, INTO AND ALONG M4, INTO R214 VIA LBERT LUTHULI STREET INTO BALCOMBE ROAD TO KWA DUKUZA/STANGER TAXI RANK
	RETURN TRIP.		
	INTO R214 VIA U	JMHLALI, INTO AND ALONG M4 TO DURBAN,	LCOMBE ROAD, INTO CHIEF ALBERT LUTHULI STREET, JOIN THE R102 VIA SHAKASKRAAL, INTO ARGYLE ROAD, LEFT INTO UMGENI ROAD, RIGHT INTO LEOPOLD STREET, RIGHT NTO ALBERT STREET, INTO CARTWRIGHT FLATS TAXI RANK.
12.12		0049749 - DURBAN TO MKUZE ED TAXI RANK IN DURBAN TO APPROVED TA	XI RANK IN MKUZE DIRECT AND RETURN.
		IGHT FLATS TAXI RANK INTO UMGENI ROAD MKUZE MAIN ROAD, INTO EAGLE AVENUE TO	TURN INTO ARGYLE ROAD AND JOIN M4 PROCEED TO N2 AT BALLITO, INTO AND ALONG O MKUZE TAXI RANK AND RETURN.
	RETURN		
	RIGHT INTO ARE LEFT INTO ALBE	GYLE ROAD, LEFT INTO UMGENI ROAD, RIGH ERT STREET TO CARTWRIGHT FLATS TAXI R	ROAD, INTO AND ALONG N2, JOIN M4 AT BALLITO, PROCEED ALONG M4 TO DURBAN, IT INTO LEOPOLD STREET, RIGHT INTO WARWICK AVENUE, RIGHT INTO ALICE STREET, ANK.
12.13		0049743 - DURBAN TO MELMOTH ED TAXI RANKS IN DURBAN TO APPROVED T	AXI RANK IN MELMOTH DIRECT AND RETURN.
			NTO FIRST AVENUE / STAMFORDHILL ROAD INTO ARGYLE ROAD JOIN M4 PROCEED TO N2 R66 TO MELMOTH, INTO AND VICTORIA STREET TO MELMOTH TAXI RANK AND RETURN.
	RETURN		
	DURBAN, RIGHT		AND ALONG R66, INTO AND ALONG N2, JOIN M4 AT BALLITO; PROCEED ALONG M4 TO OAD, RIGHT INTO LEOPOLD STREET, RIGHT IN TO WARWICK AVENUE, RIGHT INTO ALICE O CRABBE STREET TAXI RANK.
12.14		0049740 - DURBAN TO GINGINDLOVU	
	ROAD JOIN M4 I		, INTO OSBORNE STREET, INTO FIRST AVENUE / STAMFORDHILL ROAD INTO ARGYLE ING THE N2 TO R258, INTO AND ALONG R258, INTO AND ALONG ROAD R102 TO MAIN O GINGINDLOVU TAXI RANK AND RETURN.
	BALLITO, PROC	EED ALONG M4 TO DURBAN, RIGHT INTO AR	D MAIN STREET, INTO AND ALONG R102, INTO AND ALONG R258, INTO N2, JOIN M4 AT GYLE ROAD, LEFT INTO UMGENI ROAD, RIGHT INTO LEOPOLD STREET, RIGHT INTO ALBERT STREET, INTO UMGENI ROAD TO CRABBE STREET TAXI RANK.

		transport Department: Transport Province of KwaZulu-Natal		GAZETTE LGKZNG18-2020-DEC REGION: ALL
12.15			ED TAXI RANK IN MTUBATUBA DIRECT AND RETU	RN
	PROCEED TO N	2 AT BALLITO, INTO AND ALONG N2 TO	OSBORNE STREET INTO FIRST AVENUE / STAM BHOBOZA ROAD (MTUBATUBA) INTO AND ALONO D, INTO AND ALONG NYATHI ROAD TO MTUBATU	G BHOBOZA ROAD, INTO AND ALONG
	RETURN TRIP.			
	INTO AND ALON INTO UMGENI R UMGENI ROAD	IG BHOBOZA ROAD, INTO AND ALONG N OAD, RIGHT INTO LEOPOLD STREET, R TO CRABBE STREET TAXI RANK	NG NYATHI ROAD, INTO AND ALONG JOHN ROSS 12, JOIN M4 AT BALLITO, PROCEED ALONG M4 TO IGHT INTO WARWICK AVENUE, RIGHT INTO ALIC	D DURBAN, RIGHT INTO ARGYLE ROAD, LEFT
12.16		049752 - DURBAN TO NONGOMA ED TAXI RANK IN DURBAN TO APPROVE	ED TAXI RANK IN NONGOMA .	
	FORWARD TRIP			
	M4 PROCEED T		OSBORNE STREET, INTO FIRST AVENUE / STAM TO R66, INTO AND ALONG R66 BY PASSING ESH ANK AND RETURN.	
	RETURN TRIP.			
	AND ALONG N2, STREET, RIGHT	JOIN M4 AT BALLITO, PROCEED ALONG INTO WARWICK AVENUE, RIGHT INTO	BY PASSING ULUNDI, INTO AND ALONG R34, INTO G M4 TO DURBAN, RIGHT INTO ARGYLE ROAD, LI ALICE STREET, LEFT INTO ALBERT STREET, UMO	EFT INTO UMGENI ROAD, RIGHT INTO LEÓPOLD
12.17		0049733 - DURBAN TO DUNDEE		
	N3 AND PROCE		REET, INTO FIRST AVENUE JOIN EPSOME ROAD LONG R103, JOIN N11 PROCEED TO R692 TO DU E AND RETURN.	
			R68, INTO AND ALONG R692, INTO AND ALONG N CH ROAD, ALICE STREET, LEFT INTO ALBERT ST	
12.18		0049745 - DURBAN TO BABANANGO ED TAXI RANK IN DURBAN TO APPROVE	ED TAXI RANK IN BABANANGO DIRECT AND RETU	JRN.
			ROAD TURN INTO ARGYLE ROAD AND JOIN M4 PF ALONG R68 TO TAXI RANK AT BABANANGO AND	
	RETURN TRIP			
	INTO ARGYLE R INTO ALBERT S	OAD, LEFT INTO UMGENI ROAD, RIGHT TREET, TO CARTWRIGHT FLATS TAXI R	INTO AND ALONG R66, INTO N2, JOIN M4 AT BALI INTO LEOPOLD STREET, RIGHT INTO WARWICK ANK.	LITO; PHOCEED ALONG M4 TO DURBAN, HIGHT AVENUE, RIGHT INTO ALICE STREET, LEFT
12.19			ED TAXI RANK IN VRYHEID DIRECT AND RETURN	
	BALLITO INTO A		OSBORNE STREET, INTO FIRST AVENUE, STAMI /U INTO AND ALONG R34 VIA MELMOTH AND COI VRYHEID TAXI RANK AND RETURN.	
	RETURN TRIP.			
	ALONG R66 VIA UMGENI ROAD,	GINGINDLOVU, INTO AND ALONG N2, J	EET, INTO STRETCH STREET, INTO R34 WEST, IN OIN M4 AT BALLITO, PROCEED ALONG M4 TO DU INTO WARWICK AVENUE, RIGHT INTO ALICE STF	RBAN, RIGHT INTO ARGYLE ROAD, LEFT INTO
		RIP IS THE FORWARD TRIP IN REVERSE	SAVE AND EXCEPT WHERE ONE WAY STREETS SSIBLE TO THAT OF THE FORWARD TRIP AND AS	
12.20		0049736 - DURBAN TO HLUHLUWE		
			REET, INTO FIRST AVENUE / STAMFORDHILL RC UWE INTO MAIN ROAD HLULUWE, INTO HLULUW	
	RIGHT INTO AR		ND ALONG R22, INTO AND ALONG N2, JOIN M4 AT RIGHT INTO LEOPOLD STREET, RIGHT INTO WA RABBE STREET TAXI RANK	
12.21		0049734 - DURBAN TO RICHARDS BAY		
	N2 AT BALLITO,		TREET, INTO FIRST AVENUE / STAMFORDHILL RC) ALONG R34 (JOHN ROSS HIGHWAY), INTO AND	
	ALONG N2, JOIN	M4 AT BALLITO, PROCEED ALONG M4	ROAD, INTO AND ALONG BULLION ROAD, ALONG TO DURBAN, RIGHT INTO ARGYLE ROAD, LEFT II ALICE STREET, LEFT INTO ALBERT STREET, INTO	NTO UMGENI ROAD, RIGHT INTO LEOPOLD

		transport		GAZETTE
22		Department:		
		Transport		REGION: ALL
	SUR	Province of KwaZulu-Nata		REGION. ALL
12.22		049741 - DURBAN TO EMPANGENI D TAXI RANK IN DURBAN TO APPROV	ED TAXI RANKS IN EMPANGENI DIRECT AND RET	URN.
	N2 AT BALLITO,		TREET, INTO FIRST AVENUE / STAMFORDHILL RO D ALONG R66 BY PASSING GINGINDLOVU, INTO / I RANK AND RETURN.	
	RETURN			
	AND ALONG N2,	JOIN M4 AT BALLITO, PROCEED ALON	DHN ROSS HIGHWAY, RIGHT INTO R102, INTO AN G M4 TO DURBAN, RIGHT INTO ARGYLE ROAD, L ALICE STREET, LEFT INTO ALBERT STREET, INT	EFT INTO UMGENI ROAD, RIGHT INTO LEOPOLD
	N2 AT BALLITO,		TREET, INTO FIRST AVENUE / STAMFORDHILL RO D ALONG R66 BY PASSING GINGINDLOVU INTO A AIL AND RETURN.	
	RETURN			
10.00	N2, JOIN M4 AT E INTO WARWICK	BALLITO, PROCEED ALONG M4 TO DU AVENUE, RIGHT INTO ALICE STREET,	ANNER ROAD, INTO AND ALONG R102, INTO AND RBAN, RIGHT INTO ARGYLE ROAD, INTO UMGENI LEFT INTO ALBERT STREET, INTO UMGENI ROAE	ROAD, RIGHT INTO LEOPOLD STREET, RIGHT
12.23		0049760 - DURBAN TO WELKOM.		
	HARRISMITH, IN	TO AND ALONG N5 VIA BETHLEHEM, S	ND ALONG UMGENI ROAD, RIGHT INTO AND ALC ENEKAL, INTO AND ALONG R70 VIA VENTERSBEI SI ROAD TO TAXI RANK IN WELKOM AND RETURN	RG, INTO AND ALONG R73 VIA VIRGINIA INTO
	RETURN TRIP.			
	AND ALONG R70	VIA VENTERSBERG, INTO AND ALON	A / MOTHUSI ROAD, INTO AND ALONG POWER RC G N5 VIA SENEKAL AND BETHLEHEM, INTO HARR " STREET, INTO CARTWRIGHT FLATS TAXI RANK.	ISMITH, INTO AND ALONG N3 TO DURBAN, INTO
	ALTERNATIVELY	: VIA PINETOWN ON RETURN TRIPS T	O DURBAN (DROP PASSENGERS ONLY).	
			ETOWN INTO AND ALONG OLD MAIN ROAD RIGH NTO OLD DUTCH ROAD, ALICE STREET TO CART	
	NO PASSENGER NB: RETURN JO	IS TO BE PICKED UP IN PINETOWN.		
	THE RETURN TF	IP IS THE FORWARD TRIP IN REVERS	E SAVE AND EXCEPT WHERE ONE WAY STREETS E TO THAT OF THE FORWARD TRIP AND AS PRES	
12.24			ED TAXI RANK IN QWAQWA DIRECT AND RETURN	N
			ND ALONG UMGENI ROAD, INTO AND ALONG LE ND ALONG R57 TO PHUTHADITJABA INTO AND AI	
		'INTO AND ALONG N3 TO R74, INTO I TO QWAQWA TAXI RANK AND RETUR	and Along R74, to R712, into and along R7 [.] RN.	12, INTO AND ALONG R57 TO PHUTHADITJABA,
	RETURN TRIP.			
			MAMPOI STREET, INTO AND ALONG R57, INTO A E STREET, LEFT INTO ALBERT STREET, INTO CAI	
	ALTERNATIVELY	: VIA PINETOWN ON RETURN TRIPS T	O DURBAN (DROP PASSENGERS ONLY).	
	M13, JOIN N3 AT CARTWRIGHT FI		3 M13 TO PINETOWN INTO AND ALONG OLD MAIN N3 TO DURBAN INTO OLD DUTCH ROAD, ALICE S	
12.25		0049731 - DURBAN TO MAHLABATHINI		
	PROCEED TO N2	2 AT BALLITO, INTO AND ALONG N2 TO	TREET, INTO FIRST AVENUE / STAMFORDHILL RO R66, INTO AND ALONG R66 BY PASSING ESHOW REET TO ULUNDI TAXI RANK AND RETURN.	
	ESHOWE, INTO A	AND ALONG N2, JOIN M4 AT BALLITO, I STREET, RIGHT INTO WARWICK AVEN	REET, INTO AND ALONG R66, INTO AND ALONG F PROCEED ALONG M4 TO DURBAN, RIGHT INTO A UE, RIGHT INTO ALICE STREET, LEFT INTO ALBEI	RGYLE ROAD, LEFT INTO UMGENI ROAD, RIGHT
12.26	2206LS22071P10	053699 - DURBAN TO GINGINDLOVU		
	FROM APPROVE	D TAXI RANK IN DURBAN TO APPROV	ED TAXI RANK IN GINGINDLOVU DIRECT AND RE	TURN.
	PROCEED TO N2	2 AT BALLITO, PROCEED ALONG THE N	ORNE STREET, INTO FIRST AVENUE/STAMFORD I2 TO R258, INTO AND ALONG R258, INTO AND AL INGINDLOVU TAXI RANK AND RETURN.	
	RETURN TRIP.			
	DURBAN, RIGHT		TREET, INTO AND ALONG R258, INTO N2, JOIN M4 ENI ROAD, RIGHT INTO LEOPOLD STREET, RIGH OAD TO CRABBE STREET TAXI RANK.	

		transport	GAZETTE
2345		Department:	_
1		Transport	LGKZNG18-2020-DEC
	SAUKUME SAUK	Province of KwaZulu-Natal	REGION: ALL
12.27		0049748 - DURBAN TO ESHOWE ED TAXI RANK IN DURBAN TO APPROVED TAXI RAI	NK IN ESHOWE DIRECT AND RETURN.
	PROCEED TO N		T INTO FIRST AVENUE / STAMFORDHILL ROAD INTO ARGYLE ROAD JOIN M4 AND ALONG R66, TO ESHOWE, INTO AND ALONG JOHN ROSS HIGHWAY, INTO
	RETURN		
	BALLITO, PROCI	EED ALONG M4 TO DURBAN, RIGHT INTO ARGYLE	NG JOHN ROSS HIGHWAY, INTO AND ALONG R66, INTO AND ALONG N2, JOIN M4 AT ROAD, LEFT INTO UMGENI ROAD, RIGHT INTO LEOPOLD STREET, RIGHT INTO RT STREET, UMGENI ROAD TO CRABBE STREET TAXI RANK.
12.28	KZPRERC272803	38 - DURBAN TO STANDERTON.	
	STREET), INTO I INTO LYELL STF MBEKI DRIVE, IN	N3, PASS MOOI RIVER OFF RAMP AND TURN RIGH REET, LYELL STREET BECOMES N11, PASS NEWCA	OMES EPSOM ROAD, WHICH BECOMES INGUCE, RIGHT DAVID WEBSTER (LEOPOLD IT TO R103, PASS COLENSO, PASS ROOSBOM OFF RAMP AND TURN RIGHT TO N11, ASTLE, LEFT TO ADELADE TAMBO STREET, PASS VOLKSRUST, RIGHT TO GOVAN IGHT TO VRY STREET, RIGHT TO BURGER STREET INTO BURGER STREET INTO
	RETURN ROUTE	Ε.	
	TAMBO STREET MENTIONED BEI	, LEFT TO N11 OFF RAMP AND TURN LEFT TO R10	NI MASIYELA STREET, LEFT TO VRY STREET, LEFT TO R23, RIGHT TO ADELADE 13, PASS ROOSBOM AND COLENSO OFF RAMP AND LEFT TO N3, PASS ALL PLACES DHANNES NKOSI (ALICE STREET), LEFT TO INGCUCE (ALBERT STREET), INTO
12.29	KZPRERC272828	83 - DURBAN TO WITBANK.	
	STREET), INTO N INTO LYELL STR	N3, PASS MOOI RIVER OFF RAMP AND TURN RIGH REET, LYELL STREET BECOMING N11, PASS LADYS	OMES EPSOM ROAD, WHICH BECOMES INGUCE, RIGHT DAVID WEBSTER (LEOPOLD IT TO R103, PASS COLENSO, PASS ROOSBOM OFF RAMP AND TURN RIGHT TO N11, SMITH, PASS NEWCASTLE, PASS CHARLESTOWN, PASS VOLKSRUST, PASS HT TO R542, RIGHT TO R544, RIGHT TO BEAUTY AVENUE, TO DUVAN TAXI RANK IN
	RETURN ROUTE	E	
	AND LEFT TO R1		LEFT TO R544, RIGHT TO M35, LEFT TO N17, RIGHT TO M35, INTO N11 OFF RAMP ND LEFT TO N3, LEFT TO OLD DUTCH ROAD, INTO JOHANNES NKOSI (ALICE OAD, LEFT TO CRABBE STREET TAXI RANK.
12.30	KZPRERC27285	77 - DURBAN TO VEREENIGING	
	STREET), INTO I	N3, PASS PIETERMÁRITZBURG, PASS MOOI RIVER	OMES EPSOM ROAD, WHICH BECOMES INGUCE, RIGHT DAVID WEBSTER (LEOPOLD 8, PASS HARRISMITH, PASS WARDEN, LEFT TO R54, LEFT TO R42, RIGHT TO ENIGING TAXI RANK (RS022) AND RETURN ON THE SAME ROUTE.
	RETURN ROUTE	<u>:</u>	
		EFT TO OLD DUTCH ROAD, INTO JOHANNES NKOS	RTZOG, RIGHT R54, TO N3, PASS ALL ABOVE MENTIONED PLACES THAT ARE ON THE SI (ALICE STREET), LEFT TO INGUCE (ALBERT STREET), INTO UMGENI ROAD, LEFT TO

	transport		GAZETTE	
9	Department:		LGKZNG18-2020-DEC	
4	Transport Province of KwaZulu-Natal		REGION: ALL	
1)	Application Number: APP0126138	2)	Gazette Number: LGKZNG18-2020-DEC	
3)	Applicant: BE MSELEKU ID NO. 7108065511085 Association: WINKLESPRUIT TAXI OWNERS ASSOCIATION	4)	Applicant Address: 3718 STREET NO.510254 KINGSBURGH WEST AMANZIMTOTI	
5)	Existing Licence Holder: NOT APPLICABLE ID NO. NOT APPLICABLE	6)	4126 Existing Licence Holder Address: NOT APPLICABLE	
7)	Type of application: NEW OPERATING LICENCE	8)	Operating Licence Number: NOTAVAILABLE	
9)	Vehicle Type: MINIBUS	10)	1 X 9 (SEATED) + 0 (STANDING)	
11)	Region: NINGIZMU 1			
12.1	1 2206K62206K600051063 - WINKELSPRUIT TO ADAMS MISSION. FROM RANK SITUATED IN THE CORNER OF WINKELSPRUIT ROAD (R102) INTERSECTION WITHMAYORS MEWS INTO AND ALONG KINGSWAY ROAD TO ITS JUNCTION WITH R603, LEFT INTO R603 TO ITS JUNCTION WITH P242 AND RIGHT INTO RANK P242 TO ADAMS MISSION AT THE CORNER OF P242 AND KWAMAKHUTHA ACCESS ROAD AND RETURN ALONG THE SAME ROUTE TO WINKELSPRUIT TAXI RANK.			
12.2	2 2206LS2206K200050305 - KINGSWAY TO KINGSBURGH.			
	ALONG ROAD R603 LEFT INTO ALMOND ROAD LEFT INTO KINGSWAY ROA ROAD INTO UMDONI GR, RIGHT INTO ALMOND ROAD, LEFT INTO KINGSW			
12.3	2206LS2206K600050302 - WINKELSPRUIT TO ADAMS MISSION.			
	ADAMS MISSION TAXI RANK: FROM RANK SITUATED IN THE CORNER OF ALONG KINGSWAY ROAD TO ITS JUNCTION WITH R603, LEFT INTO R603 T AT THE CORNER OF P242 AND KWAMAKHUTHA ACCESS ROAD AND RETU	O ITS JUN	CTION WITH P242 AND RIGHT INTO RANK P242 TO ADAMS MISSION	
	DIPHINI TAXI RANK: FROM RANK SITUATED ON THE CORNER OF WINKEL KINGSWAY ROAD (R102) TO ITS JUNCTION WITH R603, LEFT INTO R603 TO PROCEED ON D995 INTO P242 WITH ITS JUNCTION WITH R603 AND RETU	D ITS JUNG	CTION WITH ROAD D995, RIGHT TO DIPHINI RANK ON D995,	
12.4	2206LS2206LS00050304 - MASHUWASE TAXI RANK FROM RANK SITUATED ON THE CORNER OF WINKELSPRUIT ROAD (R102) TO ITS JUNCTION WITH R603, LEFT INTO R603, LEFT INTO P197-3, RIGHT I SAME ROUTE IN REVERSE. OR	INTERSE NTO ROAI	CTION WITH MAYORS MEWS INTO AND ALONG KINGSWAY ROAD) A 873 TO MASHUWASE TAXI RANK AND RETURN ALONG THE	
	P197-3 TO KARRIDENE LEFT INTO LONG ROAD BECOMING LOWER ILLOV CORNER WITH MAYORS MEWS. OR	D ROAD, L	EFT INTO WINKELSPRUIT ROAD TO WINKELSPRUIT RANK AT	
	FROM RANK INTO ROAD R603, RIGHT INTO P197-3, TO ITS JUNCTION WITI P728 AT RANK AND RETURN ALONG THE SAME ROUTE OR ALTERNATIVE WITH WINKELSPRUIT ROAD AT KARREDENE, LEFT INTO WINKELSPRUIT F	LY P197-3	LEFT INTO LONG ROAD, LOWER ILLOVO ROAD TO ITS JUNCTION	
12.5	2206LS2206LS00050307 - WINKLESPRUIT TO DOONSIDE STATION FROM RANK INTO AND ALONG KINGSWAY ROAD TO ITS JUNCTION WITH SOMERSET PLACE, PROCEEDING RIGHT INTO MAIN ROAD TO DOONSIDE STATION AND RETURN ALONG THE SAME ROUTE TO WINKELSPRUIT TAXI RANK.			
12.6	2209WC2209WC00050308 - WINKLESPRUIT TO ISIPINGO (PROSPECTON)			
	FROM THE WINKELSPRUIT TAXI RANK, INTO AND ALONG KINGSWAY ROA INTO THE AVENUE EAST BECOMING BALTEX ROAD, LEFT INTO JEFFLES F KAJEE STREET RANK AND RETURN ALONG THE SAME ROUTE IN REVERS	ROAD, RÍG		
	ALTERNATIVE: LEFT JOYNER ROAD OFF RAMP FROM N2 INTO JEFFLES OLD MAIN ROAD, RIGHT INTO JADWAT STREET, LEFT KAJEE STREET TO			

		transport Department: Transport Province of KwaZulu-Natal		GAZETTE LGKZNG18-2020-DEC REGION: ALL
1)	Application Nur	nber: APP0126159	2)	Gazette Number: LGKZNG18-2020-DEC
3)	(PTY) LTD I D NO. 2019/131	GCEBO YAMAMBATHA TRADING AND PROJECTS 527/07 IUKHANANA TAXI ASSOCIATION	4)	Applicant Address: PO BOX 8362 EMPANGENI 3880
5)	Existing Licence ID NO. NOT APF	e Holder: NOT APPLICABLE PLICABLE	6)	Existing Licence Holder Address: NOT APPLICABLE
7)	Type of applicat	ion: NEW OPERATING LICENCE	8)	Operating Licence Number: LGKZN0703000333
9)	Vehicle Type: M	INIBUS	10)	1 X 15 (SEATED) + 0 (STANDING)
11)	Region: UTHUN	GULU		
12.1	START AT MANC LUWANDA AND BACK TO P253 FROM P253 THE R34 ROAD, TURN DOWN TO OLD I ZULMENT CENT IN TERMS OF O2	TAKE A U- TURN RIGHT AT KHEYIZANA STOP AND GO BAC N TURN LEFT TO JOIN UP R34 WHERE THEY ONLY DROP (I LEFT INTO BIYELA,OFF LOAD AND TURN RIGHT TO BURN MAIN ROAD, TO INYANGA MOTORS TURN RIGHT AND PROC RE THEY DROP-OFF,NOT LOADING AND TURN BACK TO EN	K TO P25 DFF. THEF E STREE CEED TO MPANGEN	WHICH TAKES YOU BACK TO P253,THEN YOU TURN RIGHT AT 3 TEN TURN LEFT TO D312 WHICH IS ALSO A CIRCLE AND COME RE IS NO LOADING DROP QALAKABUSHA,THEN STRAIGHT ALONG FRIGHT DOWN TO MAXWELL,THEN TURN LEFT TO R34 RIGHT TANNER ROAD,THEN GANS MOTORS SPARES,TURN LEFT TO II A - RANK OFFLOAD AND BACK SAME ROUTE. WELL LUWAMBA,ESIHLAHLENI,EMONDINI,KWAMAJOMELA

	De Tra	ransport epartment: ansport ovince of KwaZulu-Natal		GAZETTE LGKZNG18-2020-DEC REGION: ALL
1)	Application Number	: APP0126168	2)	Gazette Number: LGKZNG18-2020-DEC
3)	Applicant: L26 TR ID NO. 2019/239261/ Association: NOT A	07	4)	Applicant Address: 29039 PO BOX MAYDEN WHARF DURBAN 4001
5)	Existing Licence Ho ID NO. 2002/017849/	Ider: L26 TRADERS L26 TRADERS 23	6)	Existing Licence Holder Address: P.O. BOX29039 MAYDON WHARF 4068
7)	Type of application:	NORMAL TRANSFER	8)	Operating Licence Number: LGKZN1305000209
9)	Vehicle Type: OTHE	R	10)	1 X 4 (SEATED) + 0 (STANDING)
11)	Region: DURBAN CE	ENTRAL		
12.1	from pre arranged pick	144 - ships crew and their personal effects: up points within the metropolitan area of ethekwini ichards bay harbour to points within the metropolita		e metropolitan area of ethekwini and return. ii and /or to king shaka international airport and return

		transport Department: Transport Province of KwaZulu-Natal		GAZETTE LGKZNG18-2020-DEC REGION: ALL
1)	Application Num	ber: APP0126172	2)	Gazette Number: LGKZNG18-2020-DEC
	Applicant: L26 ID NO. 2019/2392 Association: NO		4)	Applicant Address: 29039 PO BOX MAYDEN WHARF DURBAN 4001
5)	Existing Licence CC T/A BOSSS ID NO. 2002/0178	Holder: L26 TRADERS CC T/A BOSSS L26 TRADERS	6)	Existing Licence Holder Address: 29039 PO BOX MAYDEN WHARF DURBAN 4001
7)	Type of application	on: NORMAL TRANSFER AND CONVERSION	8)	Operating Licence Number: 1274417
9)	Vehicle Type: M	NIBUS	10)	1 X 9 (SEATED) + 0 (STANDING)
11)	Region: DURBA	N CENTRAL		
12.1		5 - SHIPS CREW AND THEIR PERSONAL EFFECTS: NGED PICK UP POINT WITHIN THE METROPOLITAN AREA O RETURN.	FETHE	KWINI TO POINTS WITHIN THE METROPOLITAN AREA OF
12.2	FROM POINTS W	4 - SHIPS CREW AND THEIR PERSONAL EFFECTS: ITHIN THE RICHARDS BAY HARBOR TO POINTS WITHIN THE AIRPORT AND RETURN	METRO	DPOLITAN AREA OF ETHEKWINI AND/OR TO KING SHAKA

		transport Department: Transport Province of KwaZulu-Natal		GAZETTE LGKZNG18-2020-DEC REGION: ALL
1)	Application Num	ber: APP0126173	2)	Gazette Number: LGKZNG18-2020-DEC
3)	Applicant: □ L26 ID NO. 2019/2392 Association: NO		4)	Applicant Address: 29039 PO BOX MAYDEN WHARF DURBAN 4001
5)	Existing Licence CC T/A BOSSS ID NO. 2002/0178	Holder: L26 TRADERS CC T/A BOSSS L26 TRADERS 349/23	6)	Existing Licence Holder Address: 29039 PO BOX MAYDEN WHARF DURBAN 4001
7)	Type of applicati	on: NORMAL TRANSFER AND CONVERSION	8)	Operating Licence Number: 1274765
9)	Vehicle Type: OT	THER	10)	1 X 4 (SEATED) + 0 (STANDING)
11)	Region: DURBAN	I CENTRAL		
12.1		5 - SHIPS CREW AND THEIR PERSONAL EFFECTS: NGED PICK UP POINT WITHIN THE METROPOLITAN AREA C RETURN.	OF ETHE	EKWINI TO POINTS WITHIN THE METROPOLITAN AREA OF

		transport Department: Transport Province of KwaZulu-Natal		GAZETTE LGKZNG18-2020-DEC REGION: ALL
1)	Application Num	ber: APP0126171	2)	Gazette Number: LGKZNG18-2020-DEC
	Applicant: L26 ID NO. 2019/2392 Association: NO		4)	Applicant Address: 29039 PO BOX MAYDEN WHARF DURBAN 4001
- /	Existing Licence CC T/A BOSSS ID NO. 2002/0178	Holder: L26 TRADERS CC T/A BOSSS L26 TRADERS	6)	Existing Licence Holder Address: 29039 PO BOX MAYDEN WHARF DURBAN 4001
7)	Type of applicati	on: NORMAL TRANSFER AND CONVERSION	8)	Operating Licence Number: 1274764
9)	Vehicle Type: MI	NIBUS	10)	1 X 13 (SEATED) + 0 (STANDING)
11)	Region: DURBAN	N CENTRAL		
12.1	KZPRERC2829615 - SHIPS CREW AND THEIR PERSONAL EFFECTS: FROM PRE ARRANGED PICK UP POINT WITHIN THE METROPOLITAN AREA OF ETHEKWINI TO POINTS WITHIN THE METROPOLITAN AREA OF ETHEKWINI AND RETURN.			
12.2	FROM POINTS W	4 - SHIPS CREW AND THEIR PERSONAL EFFECTS: ITHIN THE RICHARDS BAY HARBOR TO POINTS WITHIN THE AIRPORT AND RETURN	METRO	DPOLITAN AREA OF ETHEKWINI AND/OR TO KING SHAKA

	Dep. Tran	ansport artment: sport rince of KwaZulu-Natal		GAZETTE LGKZNG18-2020-DEC REGION: ALL
1)	Application Number: A	PP0126177	2)	Gazette Number: LGKZNG18-2020-DEC
3)	Applicant: L26 TRAE ID NO. 2019/239261/07 Association: NOT AVA		4)	Applicant Address: 29039 PO BOX MAYDEN WHARF DURBAN 4001
5)	Existing Licence Holde ID NO. 2002/017849/23	er: 🗆 L26 TRADERS	6)	Existing Licence Holder Address: P.O. BOX29039 MAYDON WHARF 4068
7)	Type of application: No	ORMAL TRANSFER	8)	Operating Licence Number: LGKZN0405000191
9)	Vehicle Type: OTHER		10)	1 X 13 (SEATED) + 0 (STANDING)
11)	Region: DURBAN CEN	TRAL		
12.1				ROPOLITAN AREA OF ETHEKWINI AND /OR DURBAN

		transport Department: Transport Province of KwaZulu-Natal		GAZETTE LGKZNG18-2020-DEC REGION: ALL
1)	Application Nur	nber: APP0126182	2)	Gazette Number: LGKZNG18-2020-DEC
3)	Applicant: MICH ID NO. 73082703	IELLE JAINARAIN	4)	Applicant Address: 3 HIGH STREET VERULAM 4340
5)	Existing Licenc ID NO. 7207215	e Holder: N JAINARAIN 246087	6)	Existing Licence Holder Address: 3 HIGH STREET, GRANGE TOWN VERULAM, DURBAN KWAZULU NATAL
				4340
7)		tion: DECEASED TRANSFER	8)	Operating Licence Number: LGKZN1403000438
9)	Vehicle Type: M		10)	1 X 15 (SEATED) + 0 (STANDING)
11)	Region: GREAT			
12.1	FROM IRELAND JOINING MISSIC		ING EST	N RIGHT INTO MOSS STREET, TURN RIGHT INTO RUSSOM STREET, TUARY DRIVE, TURN LEFT INTO RUSSOM STREET, TURN LEFT INTO AXI RANK.
12.2	FROM IRELAND SHALIMAR ROA TO JOIN D1515, RIGHT INTO CEI VERULAM TAXI FROM IRELAND	D, TURN LEFT INTO CEMETARY ROAD, TURN LEFT P100, TU TURN RIGHT INTO P713, TURN LEFT P100, TURN AROUND A METARY ROAD, JOINING SHALIMAR ROAD, TURN LEFT INTO RANK. STREET TAXI RANK PROCEED STRAIGHT UP TO BP GARAG	T, TURN JRN LEFT AT THE N MOSS S GE, TURN	I RIGHT INTO MOSS STREET, AT FOUR WAY STOP TURN RIGHT INTO T EITHER AT D1601, D1574 (ANOTHER LEFT AT D1600) AND D1600 NDWEDWE TAXI RANK ON P100, PROCEED ON P100 AND TURN STREET, TURN LEFT INTO IRELAND STREET AND RANK AT THE N RIGHT INTO INANDA ROAD, TURN RIGHT R102, TURN LEFT P100, N D1515, TURN RIGHT P713, TURN AROUND AT THE NDWEDWE TAXI
12.3	RANK ON P100, AT THE VERULA	PROCEED ON P100 AND TURN RIGHT R102, TURN LEFT INT		DA ROAD, TURN LEFT INTO IRELAND STREET TAXI RANK AND RANK
12.5	FROM IRELAND RIGHT INTO SH DUIKER ROAD,	STREET TAXI RANK, PROCEED TO ROBOT AT MOSS STREE ALIMAR ROAD, TURN LEFT INTO CEMETARY ROAD, LEFT P1	00, LEFT	N RIGHT INTO MOSS STREET, AT THE FOPURWAY STOP, TURN T NEW GLASGLOW ROAD BECOMING LARSON ROAD, LEFT INTO IEW GLASGLOW ROAD, LEFT P100, LEFT INTO STATION PARK ROAD, E SAME ROUTE.
	FROM IRELAND P100, TURN LEF RIGHT INTO LAF	T INTO NEW GLASGLOW ROAD BECOMING LARSON ROAD,	TURN LI T P100, T	INANDA ROAD, AT ROBOT TURN RIGHT INTO R102, TURN LEFT INTO LEFT INTO DUIKER ROAD, TURN LEFT INTO NYALA ROAD, TURN TURN LEFT INTO PARK STATION ROAD, TURN AROUND ON STATION ROUTE.
12.4	2206U22206U20	0047627 - VERULAM - NDWEDWE MISSION		
	ROAD, TURN LE		ANDS, C	S STREET, AT THE FOURWAY STOP TURN RIGHT INTO SHALIMAR COTTONLANDS, NDWEDWE COURT, NDWEDWE TAXI RANK, TURN NUTE.
	PASS CANELAN	STREET TAXI RANK PROCEED TOWARDS BP GARAGE, TUP DS, COTTONLANDS, NDWEDWE COURT, NDWEDWE TAXI R RANK ON THE SAME ROUTE.	RN RIGH ANK, TU	IT INTO INANDA ROAD, TURN RIGHT INTO R102, TURN LEFT AT P100, JRN LEFT D1514, TURN AROUND AT D1570, AND RETURN TO
12.5	2206U22206LS0	0047628 - NDWEDWE TO DURBAN		
	COTTONLANDS IRELAND STREE JOINING M41 EI TURN LEFT GRE ALTERNATIVE	ET, TURN AROUND AT THE RANK AND PROCEED STRAIGHT THER TURN LEFT INTO N2 SOUTHBOUND, LEFT NORTH CO. EY STREET, TURN RIGHT PRINCE EDWARD STREET AND RA	IING SHA ON IREL AST ROA ANK	ALIMAR ROAD, TURN LEFT, PASS MOSS STREET, TURN LEFT INTO LAND STREET, TURN RIGHT INTO INANDA ROAD, TURN LEFT R102, AD BECOMING UMGENI ROAD, TURN RIGHT LEOPOLD STREET,
	PRINCE EDWAF NDWEDWE COU TURN LEFT INTO RIGHT M4 AND	ID STREET AND RANK3.2.FROM NDWEDWE MISSION ON D1. JRT, COTTONLANDS, CANELANDS, TURN RIGHT INTO CEME D IRELAND STREET, TURN AROUND AT THE RANK AND PRC FROM M4 SAME AS 3.1.	514, TUR TARY RO	NICE ROAD, TURN LEFT INTO GREY STREET, TURN RIGHT INTO RN LEFT P100, PROCEED STRAIGHT TO NDWEDWE TAXI RANK, IOAD BECOMING SHALIMAR ROAD, TURN LEFT INTO MOSS STREET, STRAIGHT ON IRELAND STREET, JOINING OLD MAIN ROAD (M27),
12.6	FROM IRELAND INTO SHALIMAF TO TONGAAT TA FROM IRELAND	R BECOMING CEMETARY ROAD, TURN RIGHT INTO P100, TU AXI RANK AND RETURN VIA THE SAME ROUTE.	RN LEFT	IN RIGHT INTO MOSS STREET AT FOUR WAY STOP, TURN RIGHT T INTO R102, PROCEED TO TONGAAT, TURN LEFT TO MARKET LANE INTO INANDA ROAD, AT THE ROBOT, TURN RIGHT INTO R102 AND RETURN VIA THE SAME ROUTE.
12.7	5.1. FROM IREL SHALIMAR ROA RIGHT INTO BAI 5.2.FROM IRELA 5.1.5.3.FROM IR	D, JOINING CEMETARY ROAD, TURN RIGHT INTO P100, TUR LCOM STREET AND RANK AT MARKET PLAZA AND RETURN IND STREET TAXI RANK PROCEED TOWARDS BP GARAGE,	IN LEFT F VIA THE TURN RI S BP GAF	IGHT INTO INANDA ROAD, TURN RIGHT R102, FROM R102 SAME AS RAGE, JOINING OLD MIAN ROAD (M27), TURN LEFT N2, TURN LEFT
12.8	FROM IRELAND SHALIMAR ROA (P530), JOINING FROM IRELAND INTO P100, TUR	D, TURN LEFT INTO CEMETARY ROAD, TURN LEFT INTO P10 P239, TURN AROUND AT THE DAM'S GATE AND RETURN TO STREET TAXI RANK PROCEED TO BP GARAGE, TURN RIGH	00, TURN O VERUL IT INTO II	I RIGHT INTO MOSS STREET, AT FOURWAY STOP, TURN RIGHT INTO N LEFT INTO NEW GLASGOW ROAD BECOMING LARSON ROAD LAM TAXI RANK ON THE SAME ROUTE.OR INANDA ROAD, AT THE ROBOT TURN RIGHT INTO R102, TURN LEFT 30), JOINING P239, TURN AROUND AT THE DAM'S GATE AND

		transport Department: Transport Province of KwaZulu-Natal	GAZETTE LGKZNG18-2020-DEC REGION: ALL
12.9	FROM IRELAND INTO SHALIMAR SCHOOL, TURN FROM IRELAND	ROAD JOINING CEMETARY ROAD, TURN RIC AROUND AT D575 AND RETURN TO VERULA STREET TAXI RANK PROCEED STRAIGHT TO	MOSS STREET, TURN RIGHT INTO MOSS STREET, AT FOUR WAY STOP, TURN RIGHT SHT P100, STRAIGHT TO JOIN WICK STREET (P99), PASSING BARRS FLAT, UMDLOTI M TAXI RANK ON THE SAME ROUTE. BP GARAGE, TURN RIGHT INTO INANDA ROAD, TURN RIGHT INTO R102, TURN RIGHT SCHOOL, TURN AROUND AT D575 AND RETURN TO VERULAM TAXI RANK ON THE SAME
12.10	FROM IRELAND INTO SHALIMAR ROUTEFROM IR	ROAD, TURN LEFT INTO CEMETARY ROAD,	DT AT MOSS STREET, TURN RIGHT INTO MOSS STREET, AT FOUR WAY STOP TURN RIGHT TURN LEFT P100, TURN LEFT L368 AND RETURN TO VERULAM TAXI RANK ON THE SAME GHT TO BP GARAGE, TURN RIGHT INTO INANDA ROAD, TURN RIGHT R102, TURN LEFT K ON THE SAME ROUTE.
12.11	FROM IRELAND LEFT N2 SOUTH	BOUND, LEFT INTO INANDA ROAD / UMGENI	TO BP GARAGE, TURN RIGHT INTO INANDA ROAD, TURN LEFT R102, JOINING M41, TURN ROAD, OFF-RAMP, STRAIGHT INTO UMGENI SERVICE ROAD, TURN RIGHT INTO UMGENI INTO ANDERSON ROAD AND RANK, RETURN BACK TO VERULAM TAXI RANK ON THE
12.12	FROM NDWEDW JOINING SHALIM TURN LEFT M41 SAME ROUTE. FROM NDWEDW	IAR ROAD, TURN LEFT INTO MOSS STREET, , TURN LEFT AT UMHLANGA ROCKS DRIVE, ⁻ /E TAXI RANK PROCEED STRAIGHT ON P100,	PASSING MAVELA, COTTONLANDS, CANELANDS, TURN RIGHT CEMETARY ROAD, TURN RIGHT INTO IRELAND STREET, JOINING OLD MAIN ROAD (M27), TURN RIGHT N2, URN LEFT AT RIDGE ROAD, INTO UMHLANGA ROCKS TAXI RANK AND RETURN VIA THE PASSING MAVELA, COTTONLANDS, CANELANDS, TURN RIGHT R102, JOINING M41, TURN DAD INTO UMHLANGA ROCKS TAXI RANK AND RETURN VIA THE SAME ROUTE.
12.13	FROM IRELAND RUSSOM STREE NEAR UMDLOTI STREET TAXI R	T, TURN RIGHT INTO TODD STREET, BECOM RIVER BRIDGE, TURN AROUND AT THE SET ANK, PROCEED STRAIGHT, TURN RIGHT INTO	T MOSS STREET, TURN RIGHT INTO MOSS STREET, AT FOURWAY STOP, TURN LEFT INTO INIG P98, TURN RIGHT P521, TURN LEFT INTO UMFOLOSI SETTLEMENT, ACCESS ROAD LEMENT AND RETURN TO VERLAM TAXI RANK ON THE SAME ROUTE. FROM IRELAND D TODD STREET, BECOMING P98, TURN RIGHT P521, TURN LEFT INTO UMFOLOSI N AROUND AT THE SETTLEMENT AND RETURN TO VERULAM TAXI RANK ON THE SAME
12.14	FROM IRELAND SHALIMAR ROA TO VERULAM TA INANDA ROAD,	D, TURN LEFT AT CEMETARY ROAD, TURN LI XXI RANK ON THE SAME ROUTE. FROM IREL	T MOSS STREET, TURN RIGHT INTO MOSS STREET, AT FOURWAY STOP, TURN RIGHT AT EFT AT P100, TURN RIGHT D1653, TURN LEFT D865, TURN AROUND AT D864 AND RETURN ND STREET TAXI RANK, PROCEED STRAIGHT UP TO BP GARAGE, TURN RIGHT INTO N RIGHT D1653, TURN LEFT D865, TURN AROUND AT D864 AND RETURN TO VERULAM

K		tuananaut		0 A 7 E T T E
25		transport Department:		GAZETTE
2		Transport		LGKZNG18-2020-DEC
	AND THE REAL PROPERTY OF	Province of KwaZulu-Natal		REGION: ALL
1)	Application Nur	nber: APP0126206	2)	Gazette Number: LGKZNG18-2020-DEC
3)	Applicant: B MA ID NO. 52062452 Association: AM		4)	Applicant Address: 3 LAGOON DRIVE RIVER VIEW VERULAM 4339
5)	Existing Licence ID NO. NOT APP	e Holder: NOT APPLICABLE PLICABLE	6)	Existing Licence Holder Address: NOT APPLICABLE
7)	Type of applicat	tion: NEW OPERATING LICENCE	8)	Operating Licence Number: NOTAVAILABLE
9)	Vehicle Type: M	INIBUS	10)	1 X 13 (SEATED) + 0 (STANDING)
11)	Region: GREAT			
12.1	FROM ANY OF T LEFT INTO MR93 QUEEN STREET	3, INTO KWAMASHU HIGHWAY (M25), INTO NORTH C	OAST ROAD (R1) DIER'S WAY TAX	KA'S KRAAL), ALONG D403 PASSING LANGALIBALELE SCHOOL, 02), INTO UMGENI ROAD – (INTO SOLDIER'S WAY, RIGHT INTO KI RANK), OR RIGHT INTO LEOPOLD STREET, RIGHT INTO TAXI RANK.
	ALONG THE N3,	OVE ROUTE INTO KWAMASHU HIGHWAY (M25), TURI	ROAD AND PRO	IE ON-RAMP TO THE N2, LEFT INTO THE ON-RAMP TO THE N3, CEED TO CENTENARY ROAD TAXI RANK), OR (INTO ALICE STREET,
	OFF-RAMP TO II ROAD (M21), AL	(1) ABOVE, INTO KWAMASHU HIGHWAY (M25), TURN NANDA ROAD (M21), INTO SEA COW LAKE ROAD, RIC	GHT INTO NORTH	E ON-RAMP TO THE N2, ALONG THE N2 – (TURN LEFT INTO THE 1 COAST ROAD, OR, TURN LEFT INTO THE OFF-RAMP TO INANDA - INTO UMGENI ROAD (R102), AND PROCEED TO SOLDIER'S WAY
	THE ROAD WHIC			NG TO D403, - (RIGHT ALONG AND LEFT INTO D403, OR, FOLLOW FT INTO MR93, INTO KWAMASHU HIGHWAY (M25), AND ALONG ANY
	HIGHWAY (M25) PROCEED TO A	AOTI 'S WAY TAXI RANK INTO FIELD STREET, INTO ALBEF , ALONG M25, INTO MAIN ROAD 93, ALONG MR93, TL	JRN RIGHT INTO ANKS ON ROAD E	UMGENI ROAD, INTO NORTH COAST ROAD, INTO KWAMASHU D403, ALONG D403 PASSING LANGALIBALELE SCHOOL, AND 0403 (MFEKA'S KRAAL). RESTRICTED FROM PICKING UP AT KWA ON THE RETURN JOURNEY.
	N3 WESTERN FI HIGHWAY (MR23 RETURN ROUTE	'S WAY TAXI RANK INTO FIELD STREET, LEFT INTO L REEWAY, ALONG THE N3, LEFT INTO THE ON-RAMP 5), INTO MR93, AND CONTINUE AS PER THE RETURN 5	TO THE N2, INTO N ROUTE 1 ABOV	
				STREET, LEFT INTO ALBERT STREET, INTO UMGENI ROAD, INTO E AS PER THE RETURN ROUTE ALTERNATIVE RETURN ROUTE.
12.2	FROM ANY OF T SCHOOL, LEFT INTO UMGENI R TURN RIGHT IN STREET, RIGHT	NTO MAIN ROAD 93, ALONG MR93, INTO KWAMÀSHI OAD, LEFT INTO ARGYLE ROAD, RIGHT INTO BRICKI FO BAY TERRACE, RIGHT INTO STANGER STREET, L INTO FIELD STREET - (AND PROCEED TO SOLDIER'	U HIĞHWAY (M25 HILL ROAD, INTO .EFT INTO ORDN S WAY TAXI RAN	D403, (MFEKA'S KRAAL), ALONG D403, PASSING LANGALIBALELE 5), INTO NORTH COAST ROAD (R102), ALONG NORTH COAST ROAD 9 POINT ROAD, OFF-LOADING PASSENGERS ALONG POINT ROAD, ANCE ROAD, LEFT INTO SOLDIER'S WAY, RIGHT INTO QUEEN K, OR, LEFT INTO LEOPOLD STREET, RIGHT INTO WARWICK (S). AND RETURN TO AMAOTI ALONG ROUTE 1.5 TO 1.8.
12.3	FROM ANY OF T	E SCHOOL, TURN LEFT INTO MAIN ROAD 93, INTO KV	VAMASHU HIGH	0403 (MFEKA'S KRAAL), ALONG ROAD D403, PASSING WAY (M25), LEFT INTO THE ON-RAMP TO THE N2, LEFT ALONG THE D MOUNT EDGECOMBE, OUTSIDE THE HOTEL AND RETURN.
12.4	2206RT2206LS0	0053489 - 1. AMAOTI TO CROSS ROADS (KWAMASHL	J).	
				DL, LEFT INTO MAIN ROAD 93, ALONG MR93, INTO KWAMASHU IOSS ROADS) TAXI RANK AND RETURN ALONG THE SAME ROUTE.
	RETURN ROUTE	4		
	4.2. KWAMASHU	CROSS ROADS TO AMAOTI		
	KWAMASHU HIC		AD 93, TURN RIG	93), INTO MALANDELA ROAD, LEFT INTO THE ON-RAMP TO HT INTO D403, ALONG D403, PASSING LANGALIBALELE SCHOOL D D403 IN AMAOTI.

		transport Department: Transport Province of KwaZulu-Natal	GAZETTE LGKZNG18-2020-DEC REGION: ALL
12.5	FROM AMAOTI (HIGHWAY (M25)		K. IS LANGALIBALELE SCHOOL, LEFT INTO MAIN ROAD 93, ALONG MR93, INTO KWAMASHU AL PARK ROAD AND PROCEED ALONG THE ON-RAMP TO M25, TURN RIGHT INTO BESTER?S
	FROM BESTER'S ALONG MR93, T INFORMAL RANK	AXI RANK TO AMAOTI 5 TAXI RANK (CORNER INDUSTRIAL PARK JRNING RIGHT INTO D403, ALONG D403 F KS ON ROAD D403 IN AMAOTI.	ROAD / MR93), INTO INDUSTRIAL PARK ROAD, RIGHT INTO THE ON-RAMP TO MAIN ROAD 93, ASSING LANGALIBALELE SCHOOL AND PROCEED TO ANY OF THE INNER CIRCLE POINTS /
		S TAXI RANK, RIGHT INTO INDUSTRIAL PA	RK ROAD, LEFT INTO FERNHAM DRIVE, LEFT INTO LENHAM DRIVE, LEFT INTO WESTHAM INNER CIRCLE POINTS / INFORMAL RANKS ON ROAD D403 IN AMAOTI.
12.6	FROM AMAOTI (SCHOOL, LEFT I R102, RIGHT INT	NTO MAIN ROAD 92, ALONG MR93 INTO K	MAL RANK, MFEKA'S KRAAL, ON ROAD D403, ALONG D403 PASSING LANGALIBALELE WAMASHU HIGHWAY, LEFT INTO THE ON-TAMP TO THE PROVINCIAL ROAD (R102), ALONG D STREET, RIGHT INTO IRELAND STREET AND PROCEED TO AN APPROVED TAXI RANK ON
12.7	FROM ANY OF T DRIVE, LEFT INT THE ON-RAMP T	O LENHAM DRIVE, RIGHT INTO NORTHER O M41, ALONG M41, LEFT INTO THE OFF-	ANKS ON ROAD D403 (MFEKA'S KRAAL), ALONG D403, TURNING LEFT JOINING WESTHAM IN DRIVE, LEFT INTO PHOENIX HIGHWAY, ALONG PHOENIX HIGHWAY, TURNING RIGHT INTO RAMP TO UMHLANGA ROCKS DRIVE (M12), LEFT INTO UMHLANGA ROCKS DRIVE, ALONG ANAGER WAY AND PROCEED TO AN APPROVED TAXI RANK ON TANAGER WAY.
12.8	FROM AMAOTI T AN UNNAMED R RETURN AFTER ZONDI WAY PICI PASSENGERS, F PASS SIPHESIHI RETURN ON HIL PASSENGERS, F PRIMARY SCHO UP PASSENGER	OAD, TURN RIGHT TO D403, AND THEN T 0,8 KM TURN RIGHT TO D403, LEFT TO M < UP PASSENGERS, RIGHT TO SIBONGILI 31GHT TO XOLANI MYEZA STREET, PICK U LE SECONDARY SCHOOL, LEFT TO JABU TOP ROAD AND TURN RIGHT TO JABU NK 31GHT TO JABU NGCOBO DRIVE, RIGHT TO DL, PICK UP PASSENGERS, RIGHT TO JA	AMED ROAD, PASS KWAGINGA PRIMARY SCHOOL, PICK UP PASSENGERS AND RETURN ON JRN RIGHT TO UNNAMED ROAD, PASS AMAOTI ISLAMI CENTRE, PICK UP PASSENGERS, TIYEDWA SITHOLE, RIGHT TO FANA KHUMALO STREET, PICK UP PASSENGERS, RIGHT TO NGCOBO STREET, PICK UP PASSENGERS, LEFT TO RAMBO KHOZA STREET PICK UP PASSENGERS, LEFT TO UKHOZI DRIVE BECOMING 20354 STREET, PICK UP PASSENGERS, NGCOBO PICK UP AND PASSENGERS, RIGHT TO HILTOP ROAD, PICK UP PASSENGERS, SCOBO DRIVE, RIGHT TO SPRING WOOD PICK UP PASSENGERS, INTO NO.4 AREA PICK UP D BUFFELLS DRIVE PICK UP PASSENGER AND LEFT TO RIVERVIEW ROAD, PASS ZENZELENI JU NGCOBO. LEFT TO UNNAMED ROAD, PICK UP PASSENGERS, AND RETURN ON D827, PICK EET SET DOWN PASSENGERS, LEFT TO MOSS STREET LEFT TO IRELAND STREET TAXI
	NOTE: IT WAS N	OTED THAT THE ASSOCIATION IS PICK U	PASSENGERS ALONG THE ENTIRE ROUTE UNTIL THE DESTINATION.

1	1				
		transport		GAZETTE	
5		Department: Transport		LGKZNG18-2020-DEC	
~	SUSSIANCE SUN	Province of KwaZulu-Natal		REGION: ALL	
1)	Application Nun	nber: APP0126211	2)	Gazette Number: LGKZNG18-2020-DEC	
3)	Applicant: N PA ID NO. 79042651 Association: DU		4)	Applicant Address: 49 PALM STREET VERULAM 4339	
5)	Existing Licence ID NO. NOT APP	e Holder: NOT APPLICABLE PLICABLE	6)	Existing Licence Holder Address: NOT APPLICABLE	
7)	Type of applicat	ion: NEW OPERATING LICENCE	8)	Operating Licence Number: NOTAVAILABLE	
9)	Vehicle Type: M		10)	1 X 15 (SEATED) + 0 (STANDING)	
11)	Region: GREAT				
12.1		0049654 - DURBAN TO STANGER			
	FROM RANKS 55 IN BROOK STREET, RIGHT INTO RUSSELL STREET, RIGHT INTO ALICE STREET BECOMING OLD FORT ROAD, LEFT INTO STANGE STREET BECOMING NORTHERN FREEWAY M4 PROCEEDING TO LEO BOYD HIGHWAY, BECOMING P398, LEFT P445, RIGHT N2, R74, LEFT INTO KIN GEORGE ROAD, LEFT INTO BALCOM STREET INTO STANGER TAXI RANK, AND RETURN ALONG THE SAME ROUTE IN REVERSE.				
	FROM RANK 55 IN BROOK STREET, RIGHT INTO RUSSELL STREET, LEFT INTO LEOPOLD STREET BECOMING CANONGATE ROAD, RIGHT TO JOIN N3 TO SPAGHETTI JUNCTION, TAKE N2 NORTH, LEFT ON R74 PROCEED SAME AS IN 1A TO BALCOM STREET TAXI RANK, STANGER AND RETURN.				
	FROM TAXI RANK IN BALCOM STREET (STANGER) RIGHT INTO R74, ON RAMP N2 SOUTH, LEFT N3, LEFT OLD DUTCH ROAD, BECOMING ALICE STREET, RIGHT INTO GREY STREET, RIGHT INTO PRINCE EDWARD STREET, LEFT INTO BROOK STREET TAXI RANK 55.				
12.2	21004R22027Q1	0049655 - DURBAN TO STANGER			
	FROM TAXI RANK 55 IN BROOK STREET, RIGHT INTO RUSSELL STREET, RIGHT INTO ALICE STREET BECOMING OLD FORT ROAD, LEFT INTO STANGER STREET BECOMING M4, LEFT ON M43 / WATSON HIGHWAY, LEFT INTO R102, RIGHT INTO MARKET LANE INTO TONGAAT TAXI RANK AND RETURN TO R102 AND PROCEED TO STANGER OR VERULAM TAXI RANK AND RETURN TO DURBAN.				
12.3		0049750 - DURBAN TO STANGER ED TAXI RANK IN DURBAN TO APPROVED TAXI RANK IN STA	NGER D	IRECT AND RE TURN	
				GYLE ROAD AND JOIN M4, INTO AND ALONG M4, INTO R214 VIA T INTO BALCOMBE ROAD TO KWA DUKUZA/STANGER TAXI RANK	
	RETURN TRIP.				
	INTO R214 VIA U		ROAD, LI	HIEF ALBERT LUTHULI STREET, JOIN THE R102 VIA SHAKASKRAAL, EFT INTO UMGENI ROAD, RIGHT INTO LEOPOLD STREET, RIGHT NTO CARTWRIGHT FLATS TAXI RANK.	
12.4	21004R2206U200	0049656 - DURBAN TO VERULAM			
		AMP ON M41 PROCEED TO R102, RIGHT INTO WICK STREE		FT INTO FIELD STREET, RIGHT INTO OLD FORT ROAD, LEFT INTO NTO IRELAND STREET TAXI RANK AND RETURN ALONG THE SAME	
	ALTERNATIVE SAME ROUTE AS THE SAME ROUT		ROAD, P	ROCEED TO IRELAND STREET TAXI RANK AND RETURN ALONG	
	STANGER STRE			X STREET, LEFT INTO R102 BECOMING M41, RIGHT INTO M4 MING LEOPOLD STREET, LEFT INTO GREY STREET, RIGHT INTO	
12.5	FROM DURBAN-	0049661 - CHARTER SERVICE VERULAM TO POINTS WITHIN PROVINCE OF KZN ONLY. OR SETTING DOWN OF PASSENGERS EN ROUTE.			
12.6	KZPRERC2818835 - DURBAN TO CORNUBIA FROM APPROVED TAXI RANK NO.62 ALONG DR. GOONAM STREET TURN LEFT TO JOE SLOVO STREET, RIGHT TO DAVID WEBSTER STREET BECOMING KE MASINGA ROAD, LEFT TO M4 (RUTH FIRST) LEFT TO M41/R102, RIGHT TO JG CHAMPION DRIVE, RIGHT TO CHRIS HANI ROAD, LEFT INTO ACCESS ROAD RIGHT INTO CORNUBIA MEDIUM DENSITY HOUSING SETTLEMENT DROP AND PICK UP PASSENGERS AND RETURN ON THE SAME ROUTE.				
	HOUSING AND F ALTERNATIVE B	MPION DRIVE INTO CORNUBIA HOUSING DEVELOPMENT, R RESIDENTIAL SETTLEMENT DROP AND PICK UP PASSENGE :	RS.		
	ALONG M41/R102 RIGHT TO DUBE EAST RESIDENTIAL SPINE LEFT TO CORNUBIA BOULEVARD, RIGHT TO MEDIUM DENSITY AND HIGH DENSITY RESIDENTIAL SETTLEMENT TAXI DROP OFF AND PICK UP PASSENGERS.				

	De 📎 💦	partment:		GAZETTE
4		ansport ovince of KwaZulu-Natal		REGION: ALL
1)	Application Number:	APP0126218	2)	Gazette Number: LGKZNG18-2020-DEC
	Applicant: BM NZUZ/ ID NO. 870509578408 Association: FOLWE		4)	Applicant Address: P O BOX 23536 ISIPINGO KWA-ZULU NATAL 4110
	Existing Licence Hol ID NO. NOT APPLICA	der: NOT APPLICABLE BLE	6)	Existing Licence Holder Address: NOT APPLICABLE
7)	Type of application:	NEW OPERATING LICENCE	8)	Operating Licence Number: NOTAVAILABLE
9)	Vehicle Type: MINIBU	SL	10)	1 X 14 (SEATED) + 0 (STANDING)
	Region: NINGIZMU 1		,	
12.1	2206PT21004R000510	23 - FOLWENI TO DURBAN		
	STARTING POINT ON D994, PASSING DEPARTMENT OF AGRICULTURE, NJAPHA STORE, ZAMAKAHLE STORE, CHARLES SABLEO HIGH SCHOOL, NATHANIEN HP SCHOOL, TURN RIGHT R603, LEFT M35, LEFT OLD MAIN ROAD, INTO JEFFELS ROAD, INTO WILCOX ROAD, PASS TRADE CENTRE, RIGHT R102/PROSPECTO ROAD, LEFT N2, LEFT INTO M4, LEFT MOORE ROAD, RIGHT WARWICK AVENUE, INTO UNIVERSITY AVENUE AND PROCEED TO THE UNIVERSITY CAR PARK RANK.			
	RETURN TRIP.			
	PARK STREET, INTO I LEFT WILCOX ROAD,	M4 / INKOSI ALBERT LUTHULI HIGHWAY, LEFT N2, PASS	DURB/	⁻ SYRINGA ROAD, LEFT BEREA ROAD, INTO WEST STREET, RIGHT IN INTERNATIONAL AIRPORT, TURN RIGHT PROSPECTON ROAD, HIP, AFTER MBHOKODWENI BRIDGE, PICK AND DROP OFF
12.2	2206PT2202JB000510	19 - 2. FOLWENI TO JACOBS.		
	FROM FOLWENI TAXI RANK ON NDABEZITHA ROAD, PROCEED ALONG NDABEZITHA ROAD, TURN RIGHT M35, TURN LEFT TO OLD MAIN ROAD, INTO JEFFELS ROAD, INTO WILCOX ROAD, PASS TRADE CENTRE, TURN RIGHT TO PROSPECTON ROAD, TURN LEFT INTO N2, PASS DURBAN INTERNATIONAL AIRPORT, LEFT INTO INKOSI ALBERT LUTHULI HIGHWAY, TURN OFF MEREWENT, RIGHT DURANTA ROAD, TURN LEFT LANSDOWNE ROAD, RIGHT LERWICK ROAD, LEFT CHAMBERLAIN ROAD, LEFT BLUFF ROAD, TURN NEHT BLAFOUR ROAD, PROCEED STRAIGHT THEN TURN LEFT INTO TEAKWOOD ROAD, INTO JACOBS ROAD, TURN AROUND AT THE M4 INTERCHANGE, BACK ALONG BALFOUR ROAD, RIGHT TO JADWAT STREET, INT ISIPINGO TAXI RANK.			PECTON ROAD, TURN LEFT INTO N2, PASS DURBAN F MEREWENT, RIGHT DURANTA ROAD, TURN LEFT LANSDOWNE N RIGHT BLAFOUR ROAD, PROCEED STRAIGHT THEN TURN LEFT INGE, BACK ALONG BALFOUR ROAD, RIGHT INTO QUALITY
12.3	2206PT2206MF000510	20 - 3. FOLWENI TO PROSPECTON.		
	ROAD, TURN RIGHT J		MPANY	D, TURN RIGHT M35, PROCEED ALONG M35, LEFT INTO OLD MAIN , TURN LEFT TO THE AVENUE EAST, TURN RIGHT PROSPECTON ISIPINGO.
12.4	2206PT2209WC00051018 - FOLWENI TO ISIPINGO FROM ISIPINGO RANK ON JADWAT STREET, RIGHT OLD MAIN ROAD, TURN RIGHT TO M35, PROCEED TOWARDS MALUKAZI TOWNSHIP. AFTER PASSING MBHOKODWENI BRIDGE, DROPPING AND PICKING OF PASSENGERS GOING TO FOLWENI, PASSING EMATSHENI AMHLOPHE, NSIMBINI, POLICE STATION, NKONKA RESERVE, DODOZA RESERVE, FOLWENI GARAGE, FOLWENI POLICE STATION, TURN LEFT NDABEZITHA ROAD, INTO FOLWENI TAXI RANK AND RETURN BACK ON THE SAME ROUTE.			
12.5	2206PT2209WC000510	021 - 4. FOLWENI TO WINKELSPRUIT.		
	ROAD, TURN RIGHT II AMANZIMTOTI, WARN	NTO KINGSWAY, OVER MBHOKODWENI BRIDGE, PASS	ATHLO	LEFT OLD MAIN ROAD, TURN RIGHT JEFFELS ROAD, INTO JOYNER HE PARK, KINGSWAY HOSPITAL, PROCEED ALONG R102, PASS I TESTING CENTRE, ALONG R102, BECOMING KINGSWAY, INTO
12.6	2206PT2209WC000510	022 - 5. GOLOKODO RESERVE TO ISIPINGO		
	M35, PASSING AMATS	SHE AMHLOPHE RESERVE, NKONKA RESERVE, NSIMBI	NI POLI	RN RIGHT M35, PASSING MALUKAZI TOWNSHIP, PROCEED ALONG CE STATION, TURN LEFT GOLOKODO HIGHWAY, PASS GOLOKODO JRCH, RETURN TO ISIPINGO RANK ON THE SAME ROUTE.

		transport Department: Transport Province of KwaZulu-Natal		GAZETTE LGKZNG18-2020-DEC REGION: ALL
1)	Application Nun	nber: APP0126219	2)	Gazette Number: LGKZNG18-2020-DEC
3)	Applicant: BM N ID NO. 87050957 Association: FC		4)	Applicant Address: P O BOX 23536 ISIPINGO KWA-ZULU NATAL 4110
5)	Existing Licence ID NO. NOT APP	e Holder: NOT APPLICABLE PLICABLE	6)	Existing Licence Holder Address: NOT APPLICABLE
7)	Type of applicat	ion: NEW OPERATING LICENCE	8)	Operating Licence Number: NOTAVAILABLE
9)	Vehicle Type: M	INIBUS	10)	1 X 14 (SEATED) + 0 (STANDING)
11)	Region: NINGIZ	MU 1		
12.1	 2.1 2206PT21004R00051023 - FOLWENI TO DURBAN STARTING POINT ON D994, PASSING DEPARTMENT OF AGRICULTURE, NJAPHA STORE, ZAMAKAHLE STORE, CHARLES SABLEO HIGH SCHOOL, NATHANIEN HP SCHOOL, TURN RIGHT R603, LEFT M35, LEFT OLD MAIN ROAD, INTO JEFFELS ROAD, INTO WILCOX ROAD, PASS TRADE CENTRE, RIGHT R102/PROSPECTO ROAD, LEFT N2, LEFT INTO M4, LEFT MOORE ROAD, RIGHT WARWICK AVENUE, INTO UNIVERSITY AVENUE AND PROCEED TO THE UNIVERSITY CAR PARK RANK. RETURN TRIP. FROM UNIVERSITY AVENUE, TURN RIGHT LANCERS ROAD, LEFT WILLS ROAD, LEFT SYRINGA ROAD, LEFT BEREA ROAD, INTO WEST STREET, RIGH PARK STREET, INTO M4 / INKOSI ALBERT LUTHULI HIGHWAY, LEFT N2, PASS DURBAN INTERNATIONAL AIRPORT, TURN RIGHT PROSPECTON ROAD, LEFT WILCOX ROAD, INTO JEFFELS ROAD, RIGHT M35, PASSING MALUKAZI TOWNSHIP, AFTER MBHOKODWENI BRIDGE, PICK AND DROP OFF PASSENGERS, LEFT NDABEZITHA ROAD AND RANK AT FOLWENI TAXI RANK. 			
12.2	2206PT2202JB00051019 - 2. FOLWENI TO JACOBS. FROM FOLWENI TAXI RANK ON NDABEZITHA ROAD, PROCEED ALONG NDABEZITHA ROAD, TURN RIGHT M35, TURN LEFT TO OLD MAIN ROAD, INTO JEFFELS ROAD, INTO WILCOX ROAD, PASS TRADE CENTRE, TURN RIGHT TO PROSPECTON ROAD, TURN LEFT INTO N2, PASS DURBAN INTERNATIONAL AIRPORT, LEFT INTO INKOSI ALBERT LUTHULI HIGHWAY, TURN OFF MEREWENT, RIGHT DURANTA ROAD, TURN LEFT LANSDOWN ROAD, RIGHT LERWICK ROAD, LEFT CHAMBERLAIN ROAD, LEFT BLUFF ROAD, TURN RIGHT BLAFOUR ROAD, PROCEED STRAIGHT THEN TURN LEFT INTO TEAKWOOD ROAD, INTO JACOBS ROAD, TURN AROUND AT THE M4 INTERCHANGE, BACK ALONG BALFOUR ROAD, RIGHT TO JADWAT STREET, LEFT M4 / INKOSI ALBERT LUTHULI HIGHWAY, LEFT N2, RIGHT PROSPECTON ROAD, LEFT OLD MAIN ROAD, RIGHT TO JADWAT STREET, INTO TARANGA RAM.			PECTON ROAD, TURN LEFT INTO N2, PASS DURBAN F MEREWENT, RIGHT DURANTA ROAD, TURN LEFT LANSDOWNE N RIGHT BLAFOUR ROAD, PROCEED STRAIGHT THEN TURN LEFT INGE, BACK ALONG BALFOUR ROAD, RIGHT INTO QUALITY
12.3	FROM AN APPR		MPANY	D, TURN RIGHT M35, PROCEED ALONG M35, LEFT INTO OLD MAIN , TURN LEFT TO THE AVENUE EAST, TURN RIGHT PROSPECTON ISIPINGO.
12.4	2206PT2209WC00051018 - FOLWENI TO ISIPINGO FROM ISIPINGO RANK ON JADWAT STREET, RIGHT OLD MAIN ROAD, TURN RIGHT TO M35, PROCEED TOWARDS MALUKAZI TOWNSHIP. AFTER PASSING MBHOKODWENI BRIDGE, DROPPING AND PICKING OF PASSENGERS GOING TO FOLWENI, PASSING EMATSHENI AMHLOPHE, NSIMBINI, POLICE STATION, NKONKA RESERVE, DODOZA RESERVE, FOLWENI GARAGE, FOLWENI POLICE STATION, TURN LEFT NDABEZITHA ROAD, INTO FOLWENI TAXI RANK AND RETURN BACK ON THE SAME ROUTE.			IG TO FOLWENI, PASSING EMATSHENI AMHLOPHE, NSIMBINI,
12.5	.5 2206PT2209WC00051021 - 4. FOLWENI TO WINKELSPRUIT. FROM FOLWENI TAXI RANK, PROCEED ALONG NDABEZITHA ROAD, RIGHT TO M35, LEFT OLD MAIN ROAD, TURN RIGHT JEFFELS ROAD, INTO JOYNE ROAD, TURN RIGHT INTO KINGSWAY, OVER MBHOKODWENI BRIDGE, PASS ATHLONE PARK, KINGSWAY HOSPITAL, PROCEED ALONG R102, PASS AMANZIMTOTI, WARNER BEACH, DOONSIDE, TURN AROUND AT THE WINKELSPRUIT TESTING CENTRE, ALONG R102, BECOMING KINGSWAY, INTO PROSPECTON ROAD, LEFT OLD MAIN ROAD, RIGHT JADWAT STREET INTO RANK.			
12.6	FROM ISIPINGO M35, PASSING A		NI POLI	RN RIGHT M35, PASSING MALUKAZI TOWNSHIP, PROCEED ALONG 2E STATION, TURN LEFT GOLOKODO HIGHWAY, PASS GOLOKODO JRCH, RETURN TO ISIPINGO RANK ON THE SAME ROUTE.

	transport Department: Transport Province of KwaZulu-Natal		GAZETTE LGKZNG18-2020-DEC REGION: ALL	
1)	Application Number: APP0126220	2)	Gazette Number: LGKZNG18-2020-DEC	
3)	Applicant: BM NZUZA ID NO. 8705095784084 Association: FOLWENI TAXI ASSOCIATION	4)	Applicant Address: P O BOX 23536 ISIPINGO KWA-ZULU NATAL 4110	
5)	Existing Licence Holder: NOT APPLICABLE ID NO. NOT APPLICABLE	6)	Existing Licence Holder Address: NOT APPLICABLE	
7)	Type of application: NEW OPERATING LICENCE	8)	Operating Licence Number: NOTAVAILABLE	
9)	Vehicle Type: MINIBUS	10)	1 X 14 (SEATED) + 0 (STANDING)	
11)	Region: NINGIZMU 1			
12.2	2206PT21004R00051023 - FOLWENI TO DURBAN STARTING POINT ON D994, PASSING DEPARTMENT OF AGRICULTURE, NJAPHA STORE, ZAMAKAHLE STORE, CHARLES SABLEO HIGH SCHOOL, NATHANIEN HP SCHOOL, TURN RIGHT R603, LEFT M35, LEFT OLD MAIN ROAD, INTO JEFFELS ROAD, INTO WILCOX ROAD, PASS TRADE CENTRE, RIGHT R102/PROSPECTO ROAD, LEFT N2, LEFT INTO M4, LEFT MOORE ROAD, RIGHT WARWICK AVENUE, INTO UNIVERSITY AVENUE AND PROCEED TO THE UNIVERSITY CAR PARK RANK. RETURN TRIP. FROM UNIVERSITY AVENUE, TURN RIGHT LANCERS ROAD, LEFT WILLS ROAD, LEFT SYRINGA ROAD, LEFT BEREA ROAD, INTO WEST STREET, RIGHT PARK STREET, INTO M4 / INKOSI ALBERT LUTHULI HIGHWAY, LEFT N2, PASS DURBAN INTERNATIONAL AIRPORT, TURN RIGHT PROSPECTON ROAD, LEFT WILCOX ROAD, INTO JEFFELS ROAD, RIGHT M35, PASSING MALUKAZI TOWNSHIP, AFTER MBHOKODWENI BRIDGE, PICK AND DROP OFF PASSENGERS, LEFT NDABEZITHA ROAD AND RANK AT FOLWENI TAXI RANK. 2206PT2202JB00051019 - 2. FOLWENI TO JACOBS. FROM FOLWENI TAXI RANK ON NDABEZITHA ROAD, PROCEED ALONG NDABEZITHA ROAD, TURN RIGHT M35, TURN LEFT TO OLD MAIN ROAD, INTO JEFFELS ROAD, INTO WILCOX ROAD, PASS TRADE CENTRE, TURN RIGHT TO PROSPECTON ROAD, TURN LEFT INTO N2, PASS DURBAN INTERNATIONAL AIRPORT, LEFT INTO INKOSI ALBERT LUTHULI HIGHWAY, TURN OFF MEREWENT, RIGHT DURANTA ROAD, TURN LEFT LANSDOWNE ROAD, RIGHT LERWICK ROAD, LEFT CHAMBERLIN ROAD, LEFT BLUFF ROAD, TURN NIGHT BLAFOUR ROAD, TURN LEFT INTO N2, PASS DURBAN INTERNATIONAL AIRPORT, LEFT INTO INKOSI ALBERT LUTHULI HIGHWAY, TURN OFF MEREWENT, RIGHT DURANTA ROAD, TURN LEFT LANSDOWNE ROAD, RIGHT LERWICK ROAD, LEFT CHAMBERLAIN ROAD, LEFT BLUFF ROAD, TURN RIGHT ROAD, PROCEED STRAIGHT THEN TURN LEFT INTO TEAKWOOD ROAD, INTO JACOBS ROAD, LEFT CHAMBERLAIN ROAD, LEFT MOAD, TURN RIGHT BLAFOUR ROAD, ROAD, ROAD, ROAD, TURN LEFT INTO TEAKWOOD ROAD, INTO JACOBS ROAD, TURN AROUND AT THE M4 INTERCHANGE, BACK ALONG BALFOUR ROAD, ROAD, RIGHT THEN TURN LEFT INTO TEAKWOOD ROAD, INTO JACOBS ROAD, TURN AROUND AT THE M4 INTERCHANGE, BACK ALONG BALFOUR ROAD, ROAD, RIGHT THEN TURN LEFT			
12.3	ISIPINGO TAXI RANK. 2206PT2206MF00051020 - 3. FOLWENI TO PROSPECTON. FROM AN APPROVED TAXI RANK IN FOLWENI, PROCEED ALONG NDA			
	ROAD, LEFT OLD MAIN ROAD, RIGHT JADWAT STREET, TO AN APPRO	DTA COMPANY	Y, TURN LEFT TO THE AVENUE EAST, TURN RIGHT PROSPECTON	
12.4	PASSING MBHOKODWENI BRIDGE, DROPPING AND PICKING OF PASS	FROM ISIPINGO RANK ON JADWAT STREET, RIGHT OLD MAIN ROAD, TURN RIGHT TO M35, PROCEED TOWARDS MALUKAZI TOWNSHIP. AFTER PASSING MBHOKODWENI BRIDGE, DROPPING AND PICKING OF PASSENGERS GOING TO FOLWENI, PASSING EMATSHENI AMHLOPHE, NSIMBINI, POLICE STATION, NKONKA RESERVE, DODOZA RESERVE, FOLWENI GARAGE, FOLWENI POLICE STATION, TURN LEFT NDABEZITHA ROAD, INTO		
12.5	2206PT2209WC00051021 - 4. FOLWENI TO WINKELSPRUIT.			
	FROM FOLWENI TAXI RANK, PROCEED ALONG NDABEZITHA ROAD, R ROAD, TURN RIGHT INTO KINGSWAY, OVER MBHOKODWENI BRIDGE, AMANZIMTOTI, WARNER BEACH, DOONSIDE, TURN AROUND AT THE PROSPECTON ROAD, LEFT OLD MAIN ROAD, RIGHT JADWAT STREET	PASS ATHLÓ	NE PARK, KINGSWAY HOSPITAL, PROCEED ALONG R102, PASS	
12.6	2206PT2209WC00051022 - 5. GOLOKODO RESERVE TO ISIPINGO			
	FROM ISIPINGO TAXI RANK ON JADWAT STREET, TURN RIGHT OLD M M35, PASSING AMATSHE AMHLOPHE RESERVE, NKONKA RESERVE, N SCHOOL, TURN LEFT INTO ENHLE HIGH SCHOOL, TURN AROUND AT	NSIMBINI POLI	CE STATION, TURN LEFT GOLOKODO HIGHWAY, PASS GOLOKODO	

		transport Department: Transport Province of KwaZulu-Natal		GAZETTE LGKZNG18-2020-DEC REGION: ALL
1) 3)	Applicant: BJ N ID NO. 78060150		2) 4)	Gazette Number: LGKZNG18-2020-DEC Applicant Address: HOUSE NO 198 PANEKENI AREA FREDVILLE ROAD INCHANGA 3670
5)	Existing Licence ID NO. NOT APP	e Holder: NOT APPLICABLE PLICABLE	6)	Existing Licence Holder Address: NOT APPLICABLE
7) 9) 11)	Vehicle Type: M Region: DURBA	N WEST	8) 10)	Operating Licence Number: NOTAVAILABLE 1 X 15 (SEATED) + 0 (STANDING)
 12.1 2100H32100H300049312 - CONDITIONS: 1.PASSENGERS MAY BE PICKED UP AND/OR SET DOWN ONLY AT DESIGNATED TAXI RANK OR TAXI STOP, WHICH SHALL EXCLUDE BUS ST 2.ON THE INBOUND TRIP TO DURBAN, PINETOWN AND PIETERMARITZBURG NO PASSENGERS MAY BE PICKED UP END ROUTE FROM ENTE N3 OR M13, UNTIL REACHING THE DESTINATION TAXI RANK. 3.ON THE RETURN TRIP TO FREDVILLE, NO PASSENGERS MAY BE SET DOWN UNTIL LEAVING THE N3 OR M13 4. ENTRY OR RANKING ON PRIVATE PROPERTY IS NOT PERMITTED WITHOUT WRITTEN PERMISSION OF THE LANDLORD, A COPY OF WHICH SUPPLIED TO THE BOARD. 5. WITHOUT HAVING ENTERED INTO AN AGREEMENT WITH OTHER OPERATORS ON A COMMON ROUTE, AS CONTEMPLATED BY SECTION 8 ACT 22 OF 2000, THE PICKING UP OR SETTING DOWN OF PASSENGERS ON SUCH ROUTE IS NOT PERMITTED. A COPY OF SUCH AGREEMEN BE SUPPLIED TO THE BOARD. 6. AT RANKS, WHETHER ON – STREET OR OFF – STREET, ONLY THE TAXIS THAT CAN BE ACCOMODATED IN THE DEMARCATED AREA MAY THE RANK, EXCESS VEHICLES MUST HOLD ELSEWHERE AT DESIGNATED HOLDING AREAS. 7. RANK PERMITS OR LETTERS OF AUTHORITY MUST BE PRODUCED IN RESPECT OF ALL RANKS IN MUNICIPAL AREAS, IN PARTICULAR MAX TOWNS AND CITIES SUCH AS PINETOWN, PIETERMARITZBURG AND DURBAN. 8. THE ALLOCATION OF ANY ROUTE OR PORTION OF A ROUTE IS SUBJECT TO THE CONDITION THAT IT HAS BEEN APPROVED AND ALLOCA GOOD FAITH AND THAT SUCH ROUTE WILL BE INVALID SHOULD IT TRANSPIRE THAT THE ROUTE OR PORTION THEREOF WILL, OR HAS CAN CONFLICT DUE TO IT HAVING BEEN APPROVED BASED ON INCORRECT OR FALSE INFORMATION SUPPLIED TO THE BOARD OR AS A RESUL ERROR. IN SUCH INSTANCE THE OPERATING LICENCE MUST BE RETURNED TO THE BOARD FOR CORRECTION. 9.PICKING UP OR SETTING DOWN OF PASSENGERS ON THE N3 AND / OR NEAR THE PAVILLION SHOPPING CENTRE IS SPECIFICALLY FORB 				SSENGERS MAY BE PICKED UP END ROUTE FROM ENTERING THE L LEAVING THE N3 OR M13 TEN PERMISSION OF THE LANDLORD, A COPY OF WHICH MUST BE A COMMON ROUTE, AS CONTEMPLATED BY SECTION 88(2)(B) OF OUTE IS NOT PERMITTED. A COPY OF SUCH AGREEMENT MUST IN BE ACCOMODATED IN THE DEMARCATED AREA MAY OCCUPY AREAS. F ALL RANKS IN MUNICIPAL AREAS, IN PARTICULAR MAJOR CONDITION THAT IT HAS BEEN APPROVED AND ALLOCATED IN T THE ROUTE OR PORTION THEREOF WILL, OR HAS CAUSED NFORMATION SUPPLIED TO THE BOARD OR AS A RESULT OF AN E BOARD FOR CORRECTION.
12.2		0049670 - CHARTER SERVICE LE TAXI ASSOCIATION TO POINTS WITHIN PROVINCE OF	KZN ONLY.	NO PICKING UP OR SETTING DOWN OF PASSENGERS EN ROUTE.
12.3				85, BECOMING OLD DUTCH ROAD, RIGHT INTO MARKET ROAD RIGHT INTO LANCERS ROAD, LEFT INTO WILLS ROAD AND RANK 0/609) AND RETURN FROM WILLS ROAD, LEFT INTO LANCERS
12.4				
12.5	HAMMARSDALE	LE TAXI RANK, TURN RIGHT INTO P1-3, TURN LEFT INTO I , TURN LEFT INTO KELLY ROAD AND RANK OUTSIDE BEE 1049313 - FREDVILLE INCHANGA TO CATO RIDGE ABATTO	E GEE AND	RETURN ALONG THE SAME ROUTE TO FREDVILLE IN REVERSE.
12.5	FROM FREDVILI AT THE ABATTC	E TAXI RANK TURN RIGHT INTO P1-3/ R103 TURN RIGHT		EDDIE HAGAN DRIVE TOWARD CATO RIDGE ABATTOIR AND RANK
12.6	FROM FREDVILI INTO N3, RIGHT ROAD TOWARD INTO PIETERMA RETIEF STREET	INTO P418, RIGHT INTO P1-3, TURN AROUND AT CAMPER S PIETERMARITZBURG. FROM THE N3 TURN LEFT INTO C RITZ STREET, RIGHT INTO PINE STREET, RIGHT INTO BE	IOR CALTEX RDOWN MA DLD GREYT ERG STREET NTO EAST S	(FILLING STATION, CATO RIDGE DROPPING PASSENGERS, RIGHT GISTRATE COURT PROCEED ALONG P1, REJOIN N3 AT UMLAAS OWN ROAD/ CHURCH STREET, RIGHT INTO EAST STREET, LEFT FAND PROCEED TO THE TAXI RANK AT CORNER OF BERG AND STREET, LEFT INTO OLD GREYTOWN ROAD, RIGHT INTO ON RAMP ROUTE IN REVERSE TO FREDVILLE.
12.7	22068T2206NE1	0049316 - FREDVILLE INCHANGA TO HILLCREST		
	PASSENGERS, I RETURN ALONG	RIGHT INTO OLD MAIN ROAD (R103) TOWARDS HILLCRES THE SAME ROUTE TO FREDVILLE IN REVERSE.	ST, LEFT INT	NTO N3, LEFT INTO M13, LEFT INTO KASSIER ROAD DROPPING 'O INANDA ROAD (M33), RIGHT INTO HILLCREST TAXI RANK AND 13 TOWARDS HILLCREST PASS DRUMMOND, BOTHA'S HILL
				ANK AND RETURN ALONG THE SAME ROUTE TO FREDVILLE IN
12.8		0049317 - FREDVILLE INCHANGA TO PINETOWN		
	STORES, KLOOI		OLD MAIN	INTO N3, LEFT INTO M13, PASS EMBERTON GILLITS, MAYTIME ROAD, RIGHT INTO ANDERSON ROAD INTO ANDERSON ROAD TAXI

		transport		GAZETTE
27		Department:		LGKZNG18-2020-DEC
		Transport		REGION: ALL
	SAUKE SAUKE	Province of KwaZulu-Natal		HEGION. ALL
1)	Application Nun	nber: APP0126247	2)	Gazette Number: LGKZNG18-2020-DEC
3)	Applicant: GD M ID NO. 68070904 Association: MS		4)	Applicant Address: 536 ADAMS MISSION ADAMS MISSION
5)	Existing Licence	Holder: NOT APPLICABLE	6)	4100 Existing Licence Holder Address: NOT APPLICABLE
7)	Type of applicat	ion: NEW OPERATING LICENCE	8)	Operating Licence Number: NOTAVAILABLE
9)	Vehicle Type: M		10)	1 X 15 (SEATED) + 0 (STANDING)
11)	Region: NINGIZ			
12.1		0053246 - MSAHWENI TO DURBAN.		
	7.1 FIRST ALTER			
			O KNOW AS MO	DSS KOLNIK ROAD TO ITS JUNCTION WITH N2, THEN LEFT N2.
	7.2. THE ALTERN			
	ROAD INTO HUE	DRIVE M37, ACHOSS N2 INTO KINGSWAY HOAD, LEP DD ROAD, LEFT DICKENS ROAD, RIGHT N2:BOTH FIRS	ST AND SECON	OAD (ALSO R102) PASS KINGSWAY HOSPITAL, LEFT HEATHER D ALTERNATIVE INTO DURBAN.
	RIGHT RUSSEL	STREET, LEFT ALEXANDRA STREET TO RANK 119 IN NTO ON RAMP M4 ALONG THE SAME ROADS TO BOT	ALEXANDRA S	IO WEST STREET, RIGHT BROAD STREET, RIGHT SMITH STREET, IREET AND RETURN FROM ALEXANDRA STREET RANK ACROSS TIVES IN REVERSE DIRECTION.
12.2		00053250 - 10. MSAHWENI TO AMANZIMTOTI.		
	10.1. FIRST ALTE			
		RIGHT INTO KINGSWAY TO RANK OPPOSITE RAILWA D, RIGHT ISUNDU DRIVE, RIGHT ADAMS ROAD LEFT) PROCEED ALONG KINGSWAY RIGHT NDONGENI DRIVE, LEFT AND RETURN ALONG THE SAME ROUTE.
	10.2. SECOND A	LTERNATIVE.		
		EWAY, RIGHT UMDONI ROAD, LEFT LEWIS DRIVE, LE N THE SAME ROUTE.	FT NELSON RC	AD, LEFT ADAMS ROAD, RIGHT KINGSWAY AND RANK AT STATION
				NCTION OF ROAD P242 AND P197-1 FROM ANY ROUTE IN A TO RE REACHED NO PASSENGERS TO BE SET DOWN PRIOR TO THE
12.3	FROM CONDEV, EXISTING UNNA	00053240 - ILLOVO TOWNSHIP RAINBOW PARK, ILLOVU TOWNSHIP ON ROUTE R60 MED ROAD WITHIN ILLOVU TOWNSHIP AND LEFT R60 P197 (OLD NORTH COAST ROAD).	3 IN TOWNSHIF 03, SHOSI, TO J	SECTION A, B AND C AND PHASE 1- 5 ALL ALONG APPROVED UNCTION WITH ROAD P242 RIGHT P242 WOODHOUSE TO ITS
12.4	ADAMS MISSION	00053241 - MSAHWENI I RESERVE ON D1058, TO THOYANA RESERVE BANK ISE, TO ITS JUNCTION WITH ROAD P1971.	, ALONG ROAD	D1058 EKUZAMENI STORE, TO ITS JUNCTION WITH P242, RIGHT
12.5			03 ALONG THE	SE ROUTES TO ITS JUNCTION WITH ROAD P242, LEFT P242 TO ITS
12.6		00053243 - FAKAZI FAKAZI SCHOOL ON D1060 TO ITS JUNCTION WITH L	EFT R614, RIGI	IT P242 WITH ITS JUNCTION TO P197-1.
12.7			MED ROAD TO	ITS JUNCTION WITH ROAD P242 RIGHT P242 WOODHOUSE, TO ITS
12.8	FROM ZWELISH	00053245 - ZWELISHA A RANK ADAMS MISSION ALONG UNNAMED ROAD TO O ITS JUNCTION WITH ROAD P197-1.	D ITS JUNCTION	I WITH D995 TO ITS JUNCTION WITH P242, LEFT P242
12.9	FROM ISIPINGO	00053247 - ISIPINGO LEFT INTO P197 ALSO KNOW AS OLD MAIN ROAD BI THE SAME ROUTE IN THE OPPOSITE DIRECTION.	ECOMING M35,	LEFT PARDY ROAD, RIGHT HILLVIEW ROAD, ISIPINGO RANK AND
12.10	2209WC2209WC	00053248 - PROSPECTON		
	9.1. FIRST ALTE	RNATIVE.		
	PROSPECTON F	IOAD TO ITS JUNCTION WITH JOYNER ROAD, RIGHT IR PROSPECTON ROAD, INTO BALTEX ROAD, INTO T	JOYNER ROAD	D R102 OR KINGSWAY ROAD, LEFT KINGSWAY ROAD BECOMING TO ITS JUNCTION WITH THE AVENUE EAST, ALONG AVENUE EAST ST RIGHT PROSPECTON ROAD AND RETURN TO JOYNER ROAD,
	ALTERNATIVE E	BACK TO BALTEX ROAD,		
	INTO THE AVEN	UE EAST RIGHT INTO PROSPECTON ROAD SOUTH B	ECOMING JOYN	IER ROAD LEFT ON RAMP N2 SOUTH AND RETURN ALONG THE N2.
	9.2. SECOND AL	TERNATIVE.		
	RAMP PROSPEC		T EITHER THRO	P, ALONG N2 NORTH TO ITS JUNCTION WITH JOYNER ROAD OFF JUGH PROSPECTON ROAD AND RETURN TO JOYNER ROAD OR JOUTH AND RETURN ALONG THE SAME ROUTE.



GAZETTE LGKZNG18-2020-DEC REGION: ALL

1 2209WC2209WC00053252 - CHARTER SERVICE FROM MSAHWENI TAXI RANK TO POINTS WITHIN THE PROVINCE OF KZN ONLY. NO PICKING UP OR SETTING DOWN OF PASSENGERS EN ROUTE.

		transport Department: Transport		GAZETTE LGKZNG18-2020-DEC
	AND ALLER SALE	Province of KwaZulu-Natal		REGION: ALL
1) 3)	Applicant: GT D ID NO. 68113006		2) 4)	Gazette Number: LGKZNG18-2020-DEC Applicant Address: 17 BRICKFLIED ROAD NEWLANDS WEST, DURBAN KWA ZULU NATAL
5)	Existing Licence ID NO. NOT APP	e Holder: NOT APPLICABLE PLICABLE	6)	4037 Existing Licence Holder Address: NOT APPLICABLE
7)	Type of applicat	tion: NEW OPERATING LICENCE	8)	Operating Licence Number: NOTAVAILABLE
9)	Vehicle Type: M	IINIBUS	10)	1 X 15 (SEATED) + 0 (STANDING)
11)	Region: GREAT			
12.1	FROM AN APPR KENSINGTON D ARMSTRONG A' IN WILLIAM CAM WALNUT ROAD,	RIVE, INTO NEWPORT AVENUE, RIGHT INTO AUBF VENUE, AND PROCEED TO LA-LUCIA RANK, OPPO IPBELL DRIVE, LEFT INTO ADDISON DRIVE LEFT IN	RÉY DRIVE , LEFT II SITE LA-LUCIA MAI NTO UMHLANGA R KET ROAD AND PF	URN ROAD, INTO NORTHWAY, LEFT INTO BEACHWAY, LEFT INTO NTO DAVID AVENUE, LEFT INTO BREAMER AVENUE, RIGHT INTO LL FROM LA-LUCIA TAXI RANK INTO ARMSTRONG AVENUE RIGHT DCKS DRIVE, LEFT INTO NORTHWAY, INTO N.M.R AVENUE, INTO ROCEED TO RANK ON MARKET ROAD, RETURN ROUTE SAME AS 1.
	INTO TANAGER PROCEED TO LA AVENUE , INTO ORDINANCE RO	RIGHT INTO LAGOON DRIVE, RIGHT INTO LIGHTH A-LUCIA TAXI RANK, FROM LA LUCIA TAXI RANK IN KENSINGTON DRIVE , RIGHT INTO BEACH WAY , L	OUSE ROAD RIGH ITO ARMSTRONG / EFT INTO NORTHV	T INTO UMHLANGA ROCKS DRIVE, LEFT INTO ADDISON DRIVE , AVENUE , LEFT INTO WILLIAM CAMPBELL DRIVE , INTO NEWPORT VAY , INTO N.M.R AVENUE , INTO WALNUT ROAD , RIGHT INTO WARKET ROAD AND PROCEED TO THE RANK ON CENTENARY
12.3	2206LS2206LS00	0054244 - 4. UMHLANGA VIA LA LUCIA TO DURBAN	CBD.	
	DRIVE, LEFT IN AVENUE AND PI RIGHT INTO AU BLACKBURN RC	FO WILLIAM CAMPBELL DRIVE, RIGHT INTO ARMS ROCEED TO LA LUCIA TAXI RANK, BACK INTO ARM BREY DRIVE, LEFT INTO NEWPORT AVENUE , INTO	TRONG AVENUE AI ISTONG AVENUE , D KENSINGTON DR	, RIGHT INTO UMHLANGA ROCKS DRIVE, LEFT INTO ADDISON ND PROCEED TO LA LUCIA TAXI RANK , BACK INTO ARMSTRONG LEFT INTO BREAMAR AVENUE , RIGHT INTO DAVID AVENUE, IVE, RIGHT INTO BEACHWAY , RIGHT INTO NORTHWAY , INTO IT INTO LEOPOLD STREET , RIGHT INTO WARWICK AVENUE AND
12.4	2206LS2206LS00	0054245 - 5. UMHLANGA VIA REDHILL TO DURBAN	CBD.	
	FROM: TANAGER WAY TO AN APPROVED TAXI RANK IN DURBAN INTO DURBAN, INTO TANAGER WAY, LEFT INTO LAGOON DRIVE4, LEFT INTO NEWLANDS DRIVE, RIGHT INTO PARK DRIVE, LEFT INTO PROTLAND DRIVE, INTO HERALD, LEFT INTO CAMPBELL DRIVE, RIGHT INTO HERRWOOD DRIVE, INTO UMHLANGA ROCKS DRIVE, RIGHT INTO NORTHWAY, INTO BLACK BURN ROAD, LEFT INTO NORTH COAST ROAD, INTO UMGENI ROAD, RIGHT INTO LEOPOLD STREET, RIGHT INTO WARWICK AVENUE, INTO CENTENARY ROAD, TURN RIGHT AND PROCEED TO THE RANK ON CENTENARY ROAD.			
12.5	2206LS2206LS00	0054247 - 6. UMHLANGA VIA SOLDIERS WAY TO CE	ENTENARY ROAD	
	FROM TANAGER WAY TO AN APPROVED TAXI RANK IN DURBAN, INTO TANAGER WAY, RIGHT INTO LAGOON DRIVE, RIGHT INTO LIGHTHOUSE ROADS, LEFT INTO THE M4 , ALONG THE M4 , INTO STANGER STREET, RIGHT INTO ORDANANCE ROAD , INTO LEOPOLD STEET, RIGHT INTO WARWICK AVENUE , INTO CENTENARY ROAD, TURN RIGHT AND PROCEED TO THE RANK ON CENTENARY ROAD.			
12.6	2206LS2206LS00 KZN ONLY.	0054249 - CHARTER SERVICE FROM UMHLANGA R	OCKS, DURBAN N	ORTH LA LUCIA TAXI RANK TO POINTS WITHIN THE PROVINCE OF
		OR SETTING DOWN OF PASSENGERS ON ROUTE		
12.7	FROM TAXI RAN M4, INTO NORTI ADDISON DRIVE RETURN ALONG	HWAY, RIGHT INTO BEACHWAY, LEFT INTO KENSI E, AND CONTINUE TO UMHLANGA ROCKS DRIVE.	NTO OLD FORT RONGTON DRIVE, INT	DAD, LEFT INTO NMR AVENUE, LEFT INTO STANGER STREET INTO O NEWPORT AVENUE, INTO WILLIAM CAMPBELL DRIVE, LEFT INTO EWPORT AVENUE , INTO KENSINGTON DRIVE , RIGHT INTO ETURN TO APPROVED RANK.
12.8	2206U82206U200201481 - UMHLANGA ROCKS TO VERULAM FROM APPROVED TAXI RANK IN UMHALANGA ROCKS (NO 520-529) RIGHT INTO TANAGER WAY, RIGHT INTO LAGOON DRIVE, RIGHT INTO LIGHTHOUSE ROAD PROCEED INTO UMHALANGA ROCKS DRIVE (M12), RIGHT INTO CENTENARY BOULVARD LEFT INTO INLIGHT DRIVE, INTO GATE WAY DRIVE INTO GATEWAY TAXI RANK RIGHT INTO GATEWAY DRIVE, LEFT INTO INLLENIUM WAY LEFT INTO M41, R102, RIGHT INTO WICKS STREET, LEFT INTO IRELAND STREET TO APPROVED TAXI RANK IN IRELAND STREET (NO.135) AND RETURN RESTRICTION: NO PICKING UP OR SETTING DOWN OF PASSENGERS ALONG THE ROUTE. FROM APPROVED TAXI RANK IN FROM APPROVED TAXI RANK IN UMHALANGA ROCKS (NO 520-5290 RIGHT INTO LAGOON DRIVE RIGHT INTO LIGHTHOUSE ROAD PROCEED INTO UMHALANGA ROCKS DRIVE(M12)TURN RIGHT INTO M41 TURN RIGHT INTO N2 (NORTH EXIT 190), TURN LEFT AT EXIT 190 INTO M27 (WEST) INTO IRELAND STREETPROCEED TO APPROVED TAXI RANK IN IRELAND STREET (NO.135) IN VERULAM AND RETURN. RESTRICTION: NO PICKING UP OR SETTING DOWN OF PASSENGERS ALONG THE ROUTE. FROM APPROVED TAXI RANK IN UMHALANGA ROCKS (NO 520-529) RIGHT INTO TANAGER WAY, RIGHT INTO LAGOON DRIVE, RIGHT INTO LIGHTHOUSE ROAD PROCEED INTO UMHALANGA ROCKS ORIVE (M12), RIGHT INTO TANAGER WAY, RIGHT INTO LAGOON DRIVE, RIGHT INTO LIGHTHOUSE ROAD PROCEED INTO UMHALANGA ROCKS ORIVE (M12), RIGHT INTO TANAGER WAY, RIGHT INTO LAGOON DRIVE, RIGHT INTO FLANDERS DRIVE INTO TAXI RANK IN UMUNT EDGECOMBE OPPOSITE MOUNT EDGECOMBE HOTEL AND RETURN. FROM APPROVED TAXI RANK IN UMHALANGA ROCKS (NO 520-529) RIGHT INTO TANAGER WAY, RIGHT INTO LAGOON DRIVE, RIGHT INTO LIGHT HOUSE ROAD, PROCEED INTO UMHALANGA ROCKS (NO 520-529) RIGHT INTO TANAGER WAY, RIGHT INTO LAGOON DRIVE, RIGHT INTO LIGHT HOUSE ROAD, PROVED TAXI RANK IN UMHLANGA ROCKS (NO 520-529) RIGHT INTO TANAGER WAY, RIGHT INTO LAGOON DRIVE, RIGHT INTO LIGHT HOUSE ROAD, PROVED TAXI RANK IN UMHLANGA ROCKS (NO 520-529) RIGHT INTO TANAGER WAY, RIGHT INTO LAGOON DRIVE, RIGHT INTO LIGHT HOUSE ROAD, PROVED TAXI RANK IN UMHLANGA ROCKS (NO 520-529) RIGHT INTO TANAGER WAY, RIGHT I			

		transport Department: Transport Province of KwaZulu-Nata	GAZETTE LGKZNG18-2020-DEC REGION: ALL
12.9	FROM UMHLANG ROCKS DRIVE, T RIGHT TO GATE ROAD, TURN RIG	URN RIGHT TÒ GATEWAY ROÁD, TU WAY AVENUE, TURN LEFT TO MILLEN	RIGHT TO LAGOON DRIVE, TURN RIGHT TO LIGHTHOUSE ROAD, TURN LEFT TO UMHLANGA RN RIGHT TO GATEWAY AVENUE, INTO GATEWAY PICK UP POINT, PICK UP PASSENGERS, TURN INIUM WAY, JOIN M41, TURN RIGHT TO JG CHAMPION, TURN RIGHT TO R102, LEFT TO SYRINGA UNNAMED ROAD, INTO CORNUBIA RESIDENTIAL AREA SET DOWN AND PICK UP PASSENGERS
12.10	FROM APPROVE STREET, INTO O AVENUE, INTO W RIGHT TO WILLI/ UMHLANGA ROO ROCKS DRIVE, F	LD FORT ROAD, LEFT TO MNR AVEN VILLIAM CAMPBELL DRIVE, LEFT TO A AM CAMPBELL , INTO NEWPORT AVE XS DRIVE, AND RETURN ALONG APF	RY ROAD) TO DURBAN NORTH FROM TAXI RANK NO. ON MARKET ROAD, LEFT INTO ALICE JE, INTO M4, INTO NORTHWAY, RIGHT TO BEACH WAY, LEFT TO KENSINGTON, INTO NEWPORT I.DDISON DRIVE, AND CONTINUE TO UMHLANGA ROCKS DRIVE, RETURN ALONG ADDISON DRIVE, NUE, INTO KENSINGTON DRIVE, RIGHT TO MARGARET MAYTOM AVENUE, AND PROCEED TO ROVED TAXI RANK,RIGHT TO LAGOON DRIVE, RIGHT TO LIGHTHOUSE ROAD, INTO UMHLANGA ATEWAY DRIVE, TURN LEFT INTO MILLENNIUM BRIDGE, ON M41, PROCEED TO (R102) NG DEVELOPMENT.
12.11	FROM UMHLANG TO GATEWAY DI TO MILLENIUM V ROAD), LEFT TO ALTERNATIVE R FROM KWAMASH WAY, RIGHT TO	RIVE, INTO GATEWAY AVENUÉ, RIGH VAY INTO M41 (R102), LEFT TO N2, OI KWAMASHU TAXI RANK AND RETUR ETURN ROUTE 1 HU TAXI RANK RIGHT TO MALANDEL/ GATEWAY AVENUE, LEFT TO GATEW	T TO LAGOON DRIVE, RIGHT TO LIGHTHOUSE ROAD, BECOMES UMHLANGA ROCKS DRIVE, RIGHT T TO GATEWAY PICK UP POINT AND PICK UP PASSENGERS, RIGHT TO GATEWAY AVENUE, LEFT F-RAMP TO KWAMASHU HIGHWAY (M25) OFF-RAMP AND TURN LEFT TO M21 (MALANDELA
	ALTERNATIVE R FROM KWAMASI WOOD DRIVE, R TO CANEGATE, I	ETURN ROUTE 2 HU TAXI RANK ROGHT TO MALANDEL IGHT TO GLEN ANIL STREET, LEFT TO LEFT TO GATEWAY AVENUE, RIGHT	A ROAD, RIGHT TO M25, OFF-RAMP AND LEFT TO R102 (NORTH COAST ROAD), LEFT TO SNEEZE D SAGE WOOD WAY, LEFT TO UMHLANGA ROCKS DRIVE, LEFT TO ARMSTRING AVENUE, RIGHT O GATEWAY PICK UP AND DROP OFF POINT, LEFT TO GATEWAY AVENUE RIGHT TO GATEWAY S LIGHTHOUSE ROAD, LEFT TO TANAGER WAY TAXI RANK.

	Department:		GAZETTE LGKZNG18-2020-DEC
	Transport Province of KwaZulu-Natal		REGION: ALL
Application Nun	nber: APP0126257	2)	Gazette Number: LGKZNG18-2020-DEC
ID NO. 68113006	616087	4)	Applicant Address: 17 BRICKFLIED ROAD NEWLANDS WEST, DURBAN KWA ZULU NATAL
		6)	4037 Existing Licence Holder Address: NOT APPLICABLE
Type of applicat	ion: NEW OPERATING LICENCE	8)	Operating Licence Number: NOTAVAILABLE
Vehicle Type: M	INIBUS	10)	1 X 15 (SEATED) + 0 (STANDING)
Region: GREAT	ER NORTH		
FROM AN APPRO KENSINGTON D ARMSTRONG AN IN WILLIAM CAM WALNUT ROAD,	OVED TAXI RANK ON BLACKBURN ROAD (RED HILL) ALC RIVE, INTO NEWPORT AVENUE, RIGHT INTO AUBREY DF VENUE, AND PROCEED TO LA-LUCIA RANK, OPPOSITE L IPBELL DRIVE, LEFT INTO ADDISON DRIVE LEFT INTO UI RIGHT INTO MANSFIELD ROAD, RIGHT INTO MARKET R	RIVE , LEFT .A-LUCIA MA MHLANGA R	INTO DAVID AVENUE , LEFT INTO BREAMER AVENUE , RIGHT INTO LL FROM LA-LUCIA TAXI RANK INTO ARMSTRONG AVENUE RIGHT IOCKS DRIVE, LEFT INTO NORTHWAY, INTO N.M.R AVENUE ,INTO
INTO TANAGER PROCEED TO LA AVENUE , INTO I ORDINANCE RO	RIGHT INTO LAGOON DRIVE, RIGHT INTO LIGHTHOUSE A-LUCIA TAXI RANK, FROM LA LUCIA TAXI RANK INTO AF KENSINGTON DRIVE, RIGHT INTO BEACH WAY, LEFT IN AD, INTO LEOPOLD STREET, RIGHT INTO WARWICK AVI	RMSTRONG	AVENUE , LEFT INTO WILLIAM CAMPBELL DRIVE , INTO NEWPORT WAY , INTO N.M.R AVENUE , INTO WALNUT ROAD , RIGHT INTO
2206LS2206LS00	0054244 - 4. UMHLANGA VIA LA LUCIA TO DURBAN CBD.		
DRIVE, LEFT INT AVENUE AND PF RIGHT INTO AUE BLACKBURN RO	O WILLIAM CAMPBELL DRIVE, RIGHT INTO ARMSTRON(ROCEED TO LA LUCIA TAXI RANK, BACK INTO ARMSTON SREY DRIVE, LEFT INTO NEWPORT AVENUE, INTO KENS AD, AND LEFT INTO NORTHCOAST ROAD INTO UMGENI	G AVENUE A NG AVENUE SINGTON DF	IND PROCEED TO LA LUCIA TAXI RANK, BACK INTO ARMSTRONG , LEFT INTO BREAMAR AVENUE, RIGHT INTO DAVID AVENUE, RIVE, RIGHT INTO BEACHWAY, RIGHT INTO NORTHWAY, INTO
2206LS2206LS00	0054245 - 5. UMHLANGA VIA REDHILL TO DURBAN CBD.		
FROM: TANAGER WAY TO AN APPROVED TAXI RANK IN DURBAN INTO DURBAN, INTO TANAGER WAY, LEFT INTO LAGOON DRIVE4, LEFT INTO NEWLANDS DRIVE, RIGHT INTO PARK DRIVE, LEFT INTO PROTLAND DRIVE, INTO HERALD, LEFT INTO CAMPBELL DRIVE, RIGHT INTO HERRWOOD DRIVE, INTO UMHLANGA ROCKS DRIVE, RIGHT INTO NORTHWAY, INTO BLACK BURN ROAD, LEFT INTO NORTH COAST ROAD, INTO UMGENI ROAD, RIGHT INTO LEOPOLD STREET, RIGHT INTO WARWICK AVENUE, INTO CENTENARY ROAD, TURN RIGHT AND PROCEED TO THE RANK ON CENTENARY ROAD.			
2206LS2206LS00	0054247 - 6. UMHLANGA VIA SOLDIERS WAY TO CENTEN	IARY ROAD	
FROM TANAGER WAY TO AN APPROVED TAXI RANK IN DURBAN, INTO TANAGER WAY, RIGHT INTO LAGOON DRIVE, RIGHT INTO LIGHTHOUSE ROADS, LEFT INTO THE M4 , ALONG THE M4 , INTO STANGER STREET, RIGHT INTO ORDANANCE ROAD , INTO LEOPOLD STEET, RIGHT INTO WARWICK AVENUE , INTO CENTENARY ROAD, TURN RIGHT AND PROCEED TO THE RANK ON CENTENARY ROAD.			
KZN ONLY.		, DURBAN N	ORTH LA LUCIA TAXI RANK TO POINTS WITHIN THE PROVINCE OF
FROM TAXI RAN M4, INTO NORTH ADDISON DRIVE RETURN ALONG	K ON MARKET ROAD, LEFT INTO ALICE STREET, INTO C IWAY, RIGHT INTO BEACHWAY, LEFT INTO KENSINGTO ;, AND CONTINUE TO UMHLANGA ROCKS DRIVE. ADDISON DRIVE, RIGHT INTO WILLIAM CAMPBELL DRI	N DRIVE, IN	TO NEWPORT AVENUE, INTO WILLIAM CAMPBELL DRIVE, LEFT INTO EWPORT AVENUE , INTO KENSINGTON DRIVE , RIGHT INTO
2206U82206U200201481 - UMHLANGA ROCKS TO VERULAM FROM APPROVED TAXI RANK IN UMHALANGA ROCKS (NO 520-529) RIGHT INTO TANAGER WAY, RIGHT INTO LAGOON DRIVE, RIGHT INTO LIGHTHOUSE ROAD PROCEED INTO UMHALANGA ROCKS DRIVE (M12), RIGHT INTO CENTENARY BOULVARD LEFT INTO TWILIGHT DRIVE, INTO GATE WAY DRIVE INTO GATEWAY TAXI RANK RIGHT INTO GATEWAY DRIVE, LEFT INTO MILLENIUM WAY LEFT INTO M41, R102, RIGHT INTO WICKS STREET, LIGHT INTO IRELAND STREET TO APPROVED TAXI RANK IN IRELAND STREET (NO.133) AND RETURN RESTRICTION: NO PICKING UP OR SETTING DOWN OF PASSENGERS ALONG THE ROUTE. FROM APPROVED TAXI RANK IN FROM APPROVED TAXI RANK IN UMHALANGA ROCKS (NO 520-5290 RIGHT INTO LAGOON DRIVE RIGHT INTO LIGHTHOUSE ROAD PROCEED INTO UMHALANGA ROCKS DRIVE (M12)TURN RIGHT INTO M41 TURN RIGHT INTO N2 (NORTH EXIT 190), TURN LEFT AT EXIT 190 INTO M27 (WEST) INTO IRELAND STREETPROCEED TO APPROVED TAXI RANK IN RELAND STREET (NO.135) IN VERULAM AND RETURN. RESTRICTION: NO PICKING UP OR SETTING DOWN OF PASSENGERS ALONG THE ROUTE. FROM APPROVED TAXI RANK IN UMHALANGA ROCKS (NO 520-529) RIGHT INTO TANAGER WAY, RIGHT INTO LAGOON DRIVE, RIGHT INTO LIGHTHOUSE ROAD PROCEED INTO UMHALANGA ROCKS (NO 520-529) RIGHT INTO TANAGER WAY, RIGHT INTO LAGOON DRIVE, RIGHT INTO FLANDERS DRIVE INTO TAXI RANK IN MOUNT EDGECOMBE OPPOSITE MOUNT EDGECOMBE HOTEL AND RETURN. FROM APPROVED TAXI RANK IN UMHALANGA ROCKS (NO 520-529) RIGHT INTO TANAGER WAY, RIGHT INTO LAGOON DRIVE, RIGHT INTO LIGHTHOUSE ROAD PROCEED INTO UMHALANGA ROCKS (NO 520-529) RIGHT INTO TANAGER WAY, RIGHT INTO LAGOON DRIVE, RIGHT INTO LIGHT HOUSE ROAD, PROCEED INTO UMHALANGA ROCKS (NO 520-529) RIGHT INTO TANAGER WAY, RIGHT INTO LAGOON DRIVE, RIGHT INTO LIGHT HOUSE ROAD, PROCEED INTO UMHALANGA ROCKS (NO 520-529) RIGHT INTO TANAGER WAY, RIGHT INTO LAGOON DRIVE, RIGHT INTO LIGHT HOUSE ROAD, PROCEED INTO UMHALANGA ROCKS (NO 520-529) RIGHT INTO TANAGER WAY, RIGHT INTO LAGOON DRIVE, RIGHT INTO LIGHT HOUSE ROAD PROCEED INTO UMHALANGA ROCKS (NO 520-529) RIGHT INTO TANAGER WAY, RIGHT INTO LAGOON DRIVE,			
	Applicant: GT D ID NO. 68113000 Association: UM ASSOCIATION Existing Licence ID NO. NOT APP Type of applicat Vehicle Type: M Region: GREAT 2206LS2206LS00 FROM AN APPROVE KENSINGTON DI ARMSTRONG AN IN WILLIAM CAM WALNUT ROAD, 2206LS2206LS00 INTO TANAGER PROCEED TO LI AVENUE, INTO UM AVENUE, INTO UM ROAD AND RETT 2206LS2206LS00 INTO TANAGER DRIVE, LEFT INT AVENUE AND PR RIGHT INTO AUE BLACKBURN RO PROCEED TO T 2206LS2206LS00 FROM: TANAGER DRIVE, LEFT INT AVENUE AND PR RIGHT INTO LEC CENTENARY RO 2206LS2206LS00 FROM: TANAGER INTO TANAGER DRIVE, LEFT INT AVENUE AND PR RIGHT INTO LEC CENTENARY RO 2206LS2206LS00 FROM TANAGEF LEFT INTO THE AVENUE, INTO UM RIGHT INTO LEC CENTENARY RO 2206LS2206LS00 FROM TANAGEF LEFT INTO THE AVENUE, INTO UM RIGHT ONORT ADDISON DRIVE RETURN ALONG MARGARET MA 2206U82206U200 FROM APPROVE LIGHTHOUSE RO EXIT 190 INTO N RESTRICTION: N FROM APPROVE LIGHTHOUSE RO FROM APPROVE	Application Number: APP0126257 Applicati: GT DLAMINI ID NO. 6811300618087 Association: UMHLANGA ROCKS DURBAN NORTH TAXI ASSOCIATION Existing Licence Holder: NOT APPLICABLE ID NO. NOT APPLICABLE Type of application: NEW OPERATING LICENCE Vehicle Type: MINIBUS Region: GREATER NORTH 2206LS2206LS00054240 - REDHILL TO LA LUCIA FROM AN APPROVED TAXI RANK ON BLACKBURN ROAD (RED HILL) ALC KINSINGTON DRIVE, INTO NEWPORT AVENUE, RIGHT INTO AUBREY DI AMMSTRONG AVENUE, AND PROCEED TO LA-LUCIA RANK, OPPOSITE L INWILLIAW CAMPBELL DRIVE, LEFT INTO ADDISON DRIVE LEFT INTO UMARKET B 2206LS2206LS00054243 - 3. UMHLANGA ROCKS TO DURBAN CED. INTO TANAGER RIGHT INTO LAGOON DRIVE, RIGHT INTO MARKET B 2206LS2206LS00054243 - 3. UMHLANGA NOACKS TO DURBAN CED. INTO TANAGER RUAY, RIGHT INTO LAGOON DRIVE, RIGHT INTO URBAN CED. INTO TANAGER WAY, RIGHT INTO LAGOON DRIVE, RIGHT INTO URBAN CED. INTO TANAGER WAY, RIGHT INTO LAGOON DRIVE, RIGHT INTO ARMSTROM VENUE, LETT INTO WILLIAM CAMPBELL DRIVE, RIGHT INTO ARMSTROM NELACKBURN ROAD, AND HOLEY LEFT INTO NORTH-WAY. INTO ARMSTROM NELACKBURN ROAD, AND HOLEY LEFT INTO NORTH-WAY. INTO ARMSTROM NELACKBURN ROAD, AND RETURN ALONG AMPPROVED TAXI RANK IN DURBAN INTO AMSTROM	Application Number: APP0126257 2) Applicant: GT DLAMINI 4) Discontine: UMHLANGA ROCKS DURBAN NORTH TAXI ASSOCIATION 4) Existing Licence Holder: NOT APPLICABLE 6) Di NO. NOT APPLICABLE 6) Vehicle Type: MINIBUS 10) Region: GREATER NORTH 10) Region: GREATER NORTH 10) Z206L52206L50054240 - REDHIL TO LA LUCIA FMOM AN APPROVED TAXI RANK ON BLACKBURN ROAD (RED HILL) ALONG BLACKI KENSINGTON DRIVE, INTO NEWPORT AVENUE, RIGHT INTO AUBREY DRIVE, LEFT ARMSTRONG VENUE, AND PROCEED TO LA-LUCIA RANK, OPPOSITE LA-LUCIA MU IN WILLAM CAMPBELL DRIVE, LEFT INTO ADDISON DRIVE LEFT INTO UMHLANGA PROVED TAXI RANK NON DRIVE, RIGHT INTO AUBREY DRIVE, LEFT ARMSTRONG RUENUE, AND PROCEED TO LA-LUCIA RANK, OPPOSITE LA-LUCIA MU IN WILLAM CAMPBELL DRIVE, LEFT INTO ADDISON DRIVE LEFT INTO MARVER LA-LUCIA MU IN WILLAM CAMPBELL DRIVE, LEFT INTO ADDISON DRIVE LEFT INTO MARVER LA-LUCIA MU IN WILLAM CAMPBELL DRIVE, LEGT INTO ADDISON DRIVE LEFT INTO MARVER LA-LUCIA MU IN MULLAM CAMPBELL DRIVE, LEGT INTO MARVER LA-LUCIA MU INTO TANAGER RIGHT INTO LAGOON DRIVE, RIGHT INTO LIGHTHOUSE ROAD RIGH PROCEED TO LA-LUCIA TAXI, RANK, FMOM LA LUCIA TO DURBAN CBD. INTO TANAGER NUAY, RIGHT INTO LAGOON DRIVE, RIGHT INTO AUBRIVER AVENUE, INTO CANDA AND RETURN ALONG THE SAME ROUTE. 2006L52206L500054243 - 4. UMHLANGA VIA LA LUCIA TO DURBAN CBD. RIGHT INTO OWELLAW CHAY ROAD. 2006L52206L500054244 - 4. UMHLANGA NOKA LA LUCIA TO DURBAN (RD.). RIGHT INTO OWELLAW RAWY TO A APP

		transport Department: Transport Province of KwaZulu-Nata	GAZETTE LGKZNG18-2020-DEC REGION: ALL
12.9	FROM UMHLANG ROCKS DRIVE, T RIGHT TO GATE ROAD, TURN RIG	URN RIGHT TÒ GATEWAY ROÁD, TU WAY AVENUE, TURN LEFT TO MILLEI	RIGHT TO LAGOON DRIVE, TURN RIGHT TO LIGHTHOUSE ROAD, TURN LEFT TO UMHLANGA RN RIGHT TO GATEWAY AVENUE, INTO GATEWAY PICK UP POINT, PICK UP PASSENGERS, TURN INIUM WAY, JOIN M41, TURN RIGHT TO JG CHAMPION, TURN RIGHT TO R102, LEFT TO SYRINGA UNNAMED ROAD, INTO CORNUBIA RESIDENTIAL AREA SET DOWN AND PICK UP PASSENGERS
12.10	FROM APPROVE STREET, INTO O AVENUE, INTO V RIGHT TO WILLI/ UMHLANGA ROO ROCKS DRIVE, F	ILD FORT ROAD, LEFT TO MNR AVEN VILLIAM CAMPBELL DRIVE, LEFT TO A AM CAMPBELL , INTO NEWPORT AVE XKS DRIVE, AND RETURN ALONG APF	RY ROAD) TO DURBAN NORTH FROM TAXI RANK NO. ON MARKET ROAD, LEFT INTO ALICE UE, INTO M4, INTO NORTHWAY, RIGHT TO BEACH WAY, LEFT TO KENSINGTON, INTO NEWPORT IDDISON DRIVE, AND CONTINUE TO UMHLANGA ROCKS DRIVE, RETURN ALONG ADDISON DRIVE, NUE, INTO KENSINGTON DRIVE, RIGHT TO MARGARET MAYTOM AVENUE, AND PROCEED TO 'ROVED TAXI RANK,RIGHT TO LAGOON DRIVE, RIGHT TO LIGHTHOUSE ROAD, INTO UMHLANGA ATEWAY DRIVE, TURN LEFT INTO MILLENNIUM BRIDGE, ON M41, PROCEED TO (R102) NG DEVELOPMENT.
12.11	FROM UMHLANG TO GATEWAY DI TO MILLENIUM V ROAD), LEFT TO ALTERNATIVE R FROM KWAMASI	RIVE, INTO GAÌEWAY AVENUÉ, RIGH VAY INTO M41 (R102), LEFT TO N2, OI I KWAMASHU TAXI RANK AND RETUR ETURN ROUTE 1 HU TAXI RANK RIGHT TO MALANDEL/	T TO LAGOON DRIVE, RIGHT TO LIGHTHOUSE ROAD, BECOMES UMHLANGA ROCKS DRIVE, RIGHT T TO GATEWAY PICK UP POINT AND PICK UP PASSENGERS, RIGHT TO GATEWAY AVENUE, LEFT F-RAMP TO KWAMASHU HIGHWAY (M25) OFF-RAMP AND TURN LEFT TO M21 (MALANDELA
	LEFT TO UMHLA ALTERNATIVE R FROM KWAMASI WOOD DRIVE, R TO CANEGATE, 1	NGA ROCKS DRIVE, BECOMES LIGH ETURN ROUTE 2 HU TAXI RANK ROGHT TO MALANDEI IGHT TO GLEN ANIL STREET, LEFT TO LEFT TO GATEWAY AVENUE, RIGHT	AY PICK UP AND DROP OFF POINT, LEFT TO GATEWAY AVENUE, HIGHT TO GATEWAY DRIVE, HOUSE ROAD, LEFT TO TANAGER WAY TAXI RANK. A ROAD, RIGHT TO M25, OFF-RAMP AND LEFT TO R102 (NORTH COAST ROAD), LEFT TO SNEEZE D SAGE WOOD WAY, LEFT TO UMHLANGA ROCKS DRIVE, LEFT TO ARMSTRING AVENUE, RIGHT TO GATEWAY PICK UP AND DROP OFF POINT, LEFT TO GATEWAY AVENUE RIGHT TO GATEWAY S LIGHTHOUSE ROAD, LEFT TO TANAGER WAY TAXI RANK.

5		transport Department:		GAZETTE
Z		Transport Province of KwaZulu-Natal		REGION: ALL
1)	Application Num	nber: APP0126262	2)	Gazette Number: LGKZNG18-2020-DEC
3)	Applicant: EMB ID NO. 78082654 Association: DU		4)	Applicant Address: 1318 TIGER ROAD WATERLOO VERULAM 4319
5)	Existing Licence ID NO. NOT APP	e Holder: NOT APPLICABLE PLICABLE	6)	Existing Licence Holder Address: NOT APPLICABLE
7)	Type of applicat	tion: NEW OPERATING LICENCE	8)	Operating Licence Number: NOTAVAILABLE
9)	Vehicle Type: M	IINIBUS	10)	1 X 15 (SEATED) + 0 (STANDING)
11)	Region: DURBA	N CENTRAL		
12.1	DURBAN TO RE	0047273 - DURBAN METRO TO REDHILL POST OFFICE DHILL VIA ALICE STREET, RUSSEL STREET, UMGENI ROAD		
12.2		0047274 - DURBAN METRO TO REDHILL POST OFFICE DHILL VIA ALICE STREET, RUSSEL STREET, UMGENI ROAD		
12.3	21004R21004R00047999 - FROM THEATRE LANE, RANK NO.82 WEST STREET LEFT INTO RUSSELL STREET RIGHT INTO ALICE STREET, LEFT INTO ALBERT STREET INTO UMGENI ROAD, INTO NORTH COAST ROAD RIGHT INTO OLD NORTH COAST ROAD TO RED HILL POST OFFICE PICK UP AND DROP OFF AND RETURN ALONG NORTH COAST ROAD, UMNGENI ROAD, SOLDIERS WAY RIGHT INTO QUEEN STREET RIGHT INTO RUSSELL STREET LEFT INTO LEOPOLD STREET, RIGHT TO WARWICK AVENUE, RIGHT INTO ALICE STREET, RIGHT INTO MARKET ROAD, LEFT INTO WUSST STREET, LEFT INTO BROOK STREET, RIGHT INTO THEATRE LANE AND PROCEED TO THE RANK 82 CONDITIONS: 1. PASSENGERS MAY BE PICKED UP AND/OR SET DOWN ONLY AT DESIGNATED TAXI RANKS OR TAXI STOPS, WHICH SHALL EXCLUDE BUS STOPS.2. ENTRY OR RANKING ON PRIVATE PROPERTY IS NOT PERMITTED WITHOUT THE WRITTEN PERMISSION OF THE LANDLORD, COPY OF WHICH MUST BE SUPPLIED TO THE BOARD.3. WITHOUT HAVIN ENTERED INTO AN AGREEMENT WITH OTHER OPERATORS ON A COMMON ROUTE, AS CONTEMPLATED BY SECTION 88 (2) (8) OF ACT 22 OF 2000, THE PICKING UP OR SETTING OF PASSENGERS ON SUCH ROUTE IS NOT PERMITTED. A COPY OF SUCH AGREEMENT MUST BE SUPPLIED TO THE BOARD.4. AT RANKS, WHETHER ON -STREET OR ON-STREET, ONLY THE TAXIS THAT CAN BE ACCOMODATED IN THE DEMARCATED AREA MAY OCCUPY THE RANK. EXCESS VEHICLES MUST HOLD ELSEWHERE AT DESIGNATED HOLD ING AREAS.			NORTH COAST ROAD TO RED HILL POST OFFICE PICK UP AND WAY RIGHT INTO QUEEN STREET RIGHT INTO RUSSELL STREET, REET, RIGHT INTO MARKET ROAD, LEFT INTO WEST STREET, LEFT .CONDITIONS: 1. PASSENGERS MAY BE PICKED UP AND/OR SET B BUS STOPS.2. ENTRY OR RANKING ON PRIVATE PROPERTY IS OF WHICH MUST BE SUPPLIED TO THE BOARD.3. WITHOUT HAVING AS CONTEMPLATED BY SECTION 88 (2) (B) OF ACT 22 OF 2000, ED. A COPY OF SUCH AGREEMENT MUST BE SUPPLIED TO THE AT CAN BE ACCOMODATED IN THE DEMARCATED AREA MAY
12.4	2206LS2206LS00147581 - DURBAN LINER FROM THEATRE LANE, RANK NO. 82 WEST STREET, LEFT INTO RUSSELL STREET, RIGHT INTO ALICE STREET, LEFT INTO ALBERT STREET INTO UMGENI ROAD, NO PICKING UP OF PASSENGERS, INTO NORTH COAST ROAD, RIGHT INTO OLD NORTH COAST ROAD TO RED HILL POST OFFICE, NO PICKING UP OF PASSENGERS AND RETURN ALONG NORTH COAST ROAD, UMGENI ROAD, SOLDIERS WAY, RIGHT INTO QUEEN STREET, RIGHT INTO RUSSELL STREET, LEFT INTO LEOPOLD STREET, RIGHT INTO WARWICK AVENUE, RIGHT INTO ALICE STREET, RIGHT INTO MARKET ROAD, LEFT INTO WEST STREET, LEFT INTO BROOK STREET, RIGHT INTO THEATRE LANE AND PROCEED TO RANK 82.			IT INTO OLD NORTH COAST ROAD TO RED HILL POST OFFICE, NO ROAD, SOLDIERS WAY, RIGHT INTO QUEEN STREET, RIGHT INTO RIGHT INTO ALICE STREET, RIGHT INTO MARKET ROAD, LEFT INTO
12.5	FROM THEATRE PROCEED ALON	220BHH2206LP00198925 - THEATRE LANE TO MAYDON WHARF FROM THEATRE LANE (RANK 82)INTO DR PIXLEY KA SEME STREET(WEST STREET) THEN LEFT INTO JOSEPH NDULI STREET(RUSSEL STREET). PROCEED ALONG JOSEPH NDULI STREET THEN LEFT INTO JULIUS NYERERE AVE (WARWICK AVE)THEN LEFT INTO MARKET ROAD. RIGHT INTO KHUZIMPI SHEZI ROAD (WILLIAMS ROAD). TURN INTO TOMATO HALL TO PICK UP PASSENGERS.		
	OF ROBOTS TUI RIGHT INTO MA CRABTREE ROA	FROM TOMATO HALL IN MARKET ROAD TURN LEFT INTO DR PIXLEY KA SEME ROAD. TURN RIGHT INTO KHUZIMPI SHEZI ROAD. AT THE SECOND SE OF ROBOTS TURN RIGHT AND PROCEED TOWARDS MARGARET MNCADI AVENUE. AT THE ROBOTS UNDER THE M4 SOUTHERN FREEWAY TURN RIGHT INTO MAYDON ROAD. PROCEED ALONG THIS ROAD AND AT THE SPLIT JUNCTION PROCEED ALONG JOHNSTONE ROAD AND TURN RIGHT INT CRABTREE ROAD. PROCEED ALONG THIS ROAD AND AT THE INTERSECTION OF SOUTH COAST ROAD A ND SOLOMON MAHLANGU DRIVE TURN RIGHT AND RETURN.		
12.6	220BHH220BHI0	0198922 - THEATRE LANE TO SETTLERS'S NURSES HOME (H	IUTCHIN	IISON ROAD).
	A. FROM THEATRE LANE (RANK 82)INTO DR PIXLEY KA SEME STREET WEST STREET THEN LEFT INTO JOSEPH NDULI STREET (RUSSELSTREET).PROCEED ALONG JOSEPH NDULI STREET THEN LEFT INTO JULIUS NYERERE AVE(WARWICK AVE).THEN LEFT INTO MARKET ROAD RIGHT INTO KHUZIMPI SHEZI ROAD(WILIAMS ROAD).TURN INTO TOMATO HALL TO PICK UP PASSENGERS.FROM TOMATO HALL IN MARKET ROAD TURN LEFT INTO DR PIXLEY KA SEME STREET. AT THE FIRST SET OF ROBOTS,TURN RIGHT INTO KHUZIMPI SHEZI ROAD. PROCEED ALONG KHUZIMPI SHEZI ROAD INTO SYDENY ROAD . PROCEED ALONG THIS ROAD AND TURN INTO FARIMOND ROAD. GO UP FARIMOND ROAD WHICH TURNS INTO HILLIER ROAD. AT THE STOP STREET TURN LEFT INTO BARTLE ROAD.THEN TURN RIGHT INTO DIRK UYS STREET. PROCEED ALONG THIS ROAD WHICH TURNS INTO HUTCHINSON ROAD INTO SETGTLER'S NURSES HOME. AT THIS POINT, MAKE A TURN AND RETURN. AS YOU GO DOWN HILLIER ROAD TURN LEFT AT THE ROBOTS INTO UMBILO ROAD. PROCEED ALONG MAGWAZA MAPHALALA STREET INTO JULIUS NYERERE AVE (WARWICK AVE) PROCEED ALONG JULIUS NYERERE AVE AND AT THE SET OF ROBOT UNDER THE FREEWAY BRIDGES,TURN RIGHT INTO JOHANNES NKOSI STREET.PROCEED ALONG JOHANNES NKOSI STREET AND TURN RIGHT INTO SOLDIERS WAY.PROCEED ALONG SOLDIERS WAY AND TURN RIGHT INTO QUEEN STREET. PROCEED ALONG UEEN STREET AND TURN RIGHT INTO JOSEPH NDULI STREET. AT THE SET OF ROBOTS TURN LEFT INTO JULIUS NYERERE AVE AND AUR TIRE TAND TURN RIGHT INTO JOSEPH NDULI STREET. AT THE SET OF ROBOTS TURN LEFT INTO SOLDIERS WAY.PROCEED ALONG SOLDIERS WAY AND TURN RIGHT INTO QUEEN STREET. PROCEED ALONG OUEEN STREET AND TURN RIGHT INTO JOSEPH NDULI STREET. AT THE SET OF ROBOTS TURN LEFT INTO JULIUS NYERERE AVE.PROCEED ALONG THIS ROAD INTO MARKET ROAD.AT THE SET OF ROBOTS TURN LEFT INTO DR PIXLEY KA SEME ROAD. AT THE FIRST SET OF ROBOTS, TURN LEFT AND BACK INTO THEATRE LANE.			
12.7	220BHH220BHJ0	00198923 - FROM THEATRE LANE TO S.J SMITH HOSTEL (WE	MA).	
	FROM THEATRE ALNE (RANK 28) INTO DR PIXLEY KA SEME STREET(WEST STREET)THEN LEFT INTO JOSEPH NDULI STREET(RUSSEL STREET).PROCEED ALONG JOSEPH NDULI STREET THEN LEFT INTO JULIUS NYERERE AVE (WARWICK AVE).THEN LEFT INTO MARKET ROAD.RIGHT INTO KHUZIMPI SHEZI ROAD (WARWICK ROAD) TURN INTO TOMATO HALL TO PICK UP PASSENGERS.			
	FROM TOMATO HALL IN MARKET ROAD TURN LEFT INTO DR PIXLEY KA SEME ROAD.AT THE ROBOTS TURN RIGHT INTO KHUZIMPI SHEZI ROAD.PROCEED ALONG THIS ROAD INTO SYDNEY ROAD. TURN LEFT INTO SARNIA ROAD.PROCEED ALONG THIS ROUTE TO JOIN SOLOMON MAHLANGU DRIVE(EDWIN SWALES DRIVE M7E).AT THE FIRST SET OF ROBOTS TURN RIGHT INTO SOUTH COAST ROAD.PROCEED ALONG COAST ROAD INTO CLAIWOOD THEN INTO MOBENI.ALONG SOUTH COAST ROAD YOU'LL COME TO AN ENGEN JABULA SERVICE STATION ON THE RIGHT. AT THIS POINT, MAKE A U TURN AND RETURN BACK.			



transport Department: Transport

Province of KwaZulu-Natal

GAZETTE LGKZNG18-2020-DEC

REGION: ALL

12.8 220BHH220BHL00198924 - THEATRE LANE TO UMHLATHUZANA.

FROM THEATRE LANE (RANK 82)INTO DR PIXLEY KA SEME STREET (WET STREET) THEN LEFT INTO JOSEPH NDULI STREET (RUSSEL STREET) PROCEED ALONG JOSEPH NDULI STREET THEN LEFT INTO JULIUS NYERERE AVE (WARWICK AVE). THEN LEFT INTO MARKET ROAD RIGHT INTO KHUZIMPI SHEZI ROAD (WILLIAMS ROAD) TURN INTO TOMATO HALL TO PICK UP PASSENGERS.

FROM TOMATO HALL IN MARKET ROAD TURN LEFT IN TO DR PIXLEY KA SEME ROAD. PROCEED ALONG THIS ROAD AND TURN RIGHT INTO PARK STREET. PROCEED ALONG PARK STREET AND TURN RIGT INTO THE CHIEF ALBERT LUTHULI SOUTHERN FREEWAY (M4) PROCEED ALONG THIS ROAD AND TAKE THE SOLOMON MAHLANGU DRIVE OFF RAMP. PROCEED ALONG THIS ROUTE TO JOIN SOLOMON MAHLANGU DRIVE (M7W). AT THE SET OF ROBOTS TURN LEFT INTO SOUTH COAST ROAD. PROCEED ALONG SOUTH COAST ROAD INTO CLAIRWOOD. WHEN IN CLAIRWOOD MAKE A U TURN AT THE INTERSECTION OF SOUTH COAST ROAD AND BLAMEY ROAD AND TURN BACK. PROCEED ALONG SOUTH COAST ROAD AND TURN LEFT INTO SEAWARD ROAD. PICK UP PASSENGERS AND PROCEED ALONG THIS ROAD WHICH TURNS INTO UMHLATUZANA ROAD. PROCEED ALONG UMHLATHUZANA ROAD AND TURN LEFT INTO HARDEN ROAD. PROCEED ALONG THIS ROAD WHICH TURNS INTO UMHLATUZANA ROAD. PROCEED ALONG UMHLATHUZANA ROAD AND TURN LEFT INTO HARDEN ROAD. PROCEED ALONG THIS ROAD INTO THE SEAVIEW INDUSTRIAL AREA. THE ROAD WINDS BACK INTO UMHLATHUZANA ROAD. PROCEED TO DROP OFF PASSENGERS AT CO, POUND ROAD AND RETURN TO CONTINUE ALONG THIS ROUTE TOWARDS DEEPDALED ROAD AT DEEPDALE ROAD MAKE A U TURN AND RETURN BACK.

5		transport Department:		GAZETTE
Z		Transport Province of KwaZulu-Natal		REGION: ALL
1)	Application Nun	nber: APP0126263	2)	Gazette Number: LGKZNG18-2020-DEC
3)	Applicant: EMB ID NO. 78082654 Association: DU		4)	Applicant Address: 1318 TIGER ROAD WATERLOO VERULAM 4319
5)	Existing Licence ID NO. NOT APP	e Holder: NOT APPLICABLE PLICABLE	6)	Existing Licence Holder Address: NOT APPLICABLE
7)	Type of applicat	tion: NEW OPERATING LICENCE	8)	Operating Licence Number: NOTAVAILABLE
9)	Vehicle Type: M	IINIBUS	10)	1 X 15 (SEATED) + 0 (STANDING)
11)	Region: DURBA	N CENTRAL		
12.1	DURBAN TO RE	0047273 - DURBAN METRO TO REDHILL POST OFFICE DHILL VIA ALICE STREET, RUSSEL STREET, UMGENI ROAD		
12.2		0047274 - DURBAN METRO TO REDHILL POST OFFICE DHILL VIA ALICE STREET, RUSSEL STREET, UMGENI ROAD		
12.3	21004R21004R00047999 - FROM THEATRE LANE, RANK NO.82 WEST STREET LEFT INTO RUSSELL STREET RIGHT INTO ALICE STREET, LEFT INTO ALBERT STREET INTO UMGENI ROAD, INTO NORTH COAST ROAD RIGHT INTO OLD NORTH COAST ROAD TO RED HILL POST OFFICE PICK UP AND DROP OFF AND RETURN ALONG NORTH COAST ROAD, UMNGENI ROAD, SOLDIERS WAY RIGHT INTO QUEEN STREET RIGHT INTO RUSSELL STREET LEFT INTO LEOPOLD STREET, RIGHT TO WARWICK AVENUE, RIGHT INTO ALICE STREET, RIGHT INTO MARKET ROAD, LEFT INTO WEST STREET, LEF INTO BROOK STREET, RIGHT INTO THEATRE LANE AND PROCEED TO THE RANK 82.CONDITIONS: 1. PASSENGERS MAY BE PICKED UP AND/OR SET DOWN ONLY AT DESIGNATED TAXI RANKS OR TAXI STOPS, WHICH SHALL EXCLUDE BUS STOPS.2. ENTRY OR RANKING ON PRIVATE PROPERTY IS NOT PERMITTED WITHOUT THE WRITEN PERMISSION OF THE LANDLORD, COPY OF WHICH MUST BE SUPPLIED TO THE BOARD.3. WITHOUT HAVIN ENTERED INTO AN AGREEMENT WITH OTHER OPERATORS ON A COMMON ROUTE, AS CONTEMPLATED BY SECTION 88 (2) (B) OF ACT 22 OF 2000, THE PICKING UP OR SETTING OF PASSENGERS ON SUCH ROUTE IS NOT PERMITTED. A COPY OF SUCH AGREEMENT MUST BE SUPPLIED TO THE BOARD. 4. AT RANKS, WHETHER ON -STREET OR ON-STREET, ONLY THE TAXIS THAT CAN BE ACCOMODATED IN THE DEMARCATED AREA MAY OCCUPY THE RANK. EXCESS VEHICLES MUST HOLD ELSEWHERE AT DESIGNATED HOLDING AREAS.			NORTH COAST ROAD TO RED HILL POST OFFICE PICK UP AND WAY RIGHT INTO QUEEN STREET RIGHT INTO RUSSELL STREET, REET, RIGHT INTO MARKET ROAD, LEFT INTO WEST STREET, LEFT .CONDITIONS: 1. PASSENGERS MAY BE PICKED UP AND/OR SET B BUS STOPS.2. ENTRY OR RANKING ON PRIVATE PROPERTY IS OF WHICH MUST BE SUPPLIED TO THE BOARD.3. WITHOUT HAVING AS CONTEMPLATED BY SECTION 88 (2) (B) OF ACT 22 OF 2000, ED. A COPY OF SUCH AGREEMENT MUST BE SUPPLIED TO THE AT CAN BE ACCOMODATED IN THE DEMARCATED AREA MAY
12.4	2206LS2206LS00147581 - DURBAN LINER FROM THEATRE LANE, RANK NO. 82 WEST STREET, LEFT INTO RUSSELL STREET, RIGHT INTO ALICE STREET, LEFT INTO ALBERT STREET INTO UMGENI ROAD, NO PICKING UP OF PASSENGERS, INTO NORTH COAST ROAD, RIGHT INTO OLD NORTH COAST ROAD TO RED HILL POST OFFICE, NO PICKING UP OF PASSENGERS AND RETURN ALONG NORTH COAST ROAD, UMGENI ROAD, SOLDIERS WAY, RIGHT INTO QUEEN STREET, RIGHT INTO RUSSELL STREET, LEFT INTO LEOPOLD STREET, RIGHT INTO WARWICK AVENUE, RIGHT INTO ALICE STREET, RIGHT INTO MARKET ROAD, LEFT INTO WEST STREET, LEFT INTO LEOPOLD STREET, RIGHT INTO THEATRE LANE AND PROCEED TO RANK 82.			IT INTO OLD NORTH COAST ROAD TO RED HILL POST OFFICE, NO ROAD, SOLDIERS WAY, RIGHT INTO QUEEN STREET, RIGHT INTO RIGHT INTO ALICE STREET, RIGHT INTO MARKET ROAD, LEFT INTO
12.5	FROM THEATRE PROCEED ALON	2208HH2206LP00198925 - THEATRE LANE TO MAYDON WHARF FROM THEATRE LANE (RANK 82)INTO DR PIXLEY KA SEME STREET(WEST STREET) THEN LEFT INTO JOSEPH NDULI STREET(RUSSEL STREET). PROCEED ALONG JOSEPH NDULI STREET THEN LEFT INTO JULIUS NYERERE AVE (WARWICK AVE)THEN LEFT INTO MARKET ROAD. RIGHT INTO KHUZIMPI SHEZI ROAD (WILLIAMS ROAD). TURN INTO TOMATO HALL TO PICK UP PASSENGERS.		
	OF ROBOTS TUI RIGHT INTO MA CRABTREE ROA	FROM TOMATO HALL IN MARKET ROAD TURN LEFT INTO DR PIXLEY KA SEME ROAD. TURN RIGHT INTO KHUZIMPI SHEZI ROAD. AT THE SECOND SE OF ROBOTS TURN RIGHT AND PROCEED TOWARDS MARGARET MNCADI AVENUE. AT THE ROBOTS UNDER THE M4 SOUTHERN FREEWAY TURN RIGHT INTO MAYDON ROAD. PROCEED ALONG THIS ROAD AND AT THE SPLIT JUNCTION PROCEED ALONG JOHNSTONE ROAD AND TURN RIGHT INT CRABTREE ROAD. PROCEED ALONG THIS ROAD AND AT THE INTERSECTION OF SOUTH COAST ROAD A ND SOLOMON MAHLANGU DRIVE TURN RIGHT AND RETURN.		
12.6	220BHH220BHI0	0198922 - THEATRE LANE TO SETTLERS'S NURSES HOME (H	IUTCHIN	IISON ROAD).
	A. FROM THEATRE LANE (RANK 82)INTO DR PIXLEY KA SEME STREET WEST STREET THEN LEFT INTO JOSEPH NDULI STREET (RUSSELSTREET).PROCEED ALONG JOSEPH NDULI STREET THEN LEFT INTO JULIUS NYERERE AVE(WARWICK AVE).THEN LEFT INTO MARKET ROAD. RIGHT INTO KHUZIMPI SHEZI ROAD(WILLIAMS ROAD).TURN INTO TOMATO HALL TO PICK UP PASSENGERS.FROM TOMATO HALL IN MARKET ROAD. TURN LEFT INTO DR PIXLEY KA SEME STREET. AT THE FIRST SET OF ROBOTS,TURN RIGHT INTO KHUZIMPI SHEZI ROAD. PROCEED ALONG KHUZIMPI SHEZI ROAD INTO SYDENY ROAD. PROCEED ALONG THIS ROAD AND TURN INTO FARIMOND ROAD. GO UP FARIMOND ROAD WHICH TURNS INTO HILLIER ROAD. AT THE STOP STREET TURN LEFT INTO BARTLE ROAD.THEN TURN RIGHT INTO DIRK UYS STREET. PROCEED ALONG THIS ROAD WHICH TURNS INTO HUTCHINSON ROAD INTO SETGTLER'S NURSES HOME. AT THIS POINT, MAKE A TURN AND RETURN. AS YOU GO DOWN HILLIER ROAD TURN LEFT AT THE ROBOTS INTO UMBILO ROAD. PROCEED ALONG MAGWAZA MAPHALALA STREET. INTO JULIUS NYERERE AVE (WARWICK AVE) PROCEED ALONG JULIUS NYERERE AVE AND AT THE SET OF ROBOT UNDER THE FREEWAY BRIDGES,TURN RIGHT INTO JOHANNES NKOSI STREET.PROCEED ALONG JOHANNES NKOSI STREET AND TURN RIGHT INTO SOLDIERS WAY. PROCEED ALONG SOLDIERS WAY AND TURN RIGHT INTO QUEEN STREET. PROCEED ALONG OUEN STREET AND TURN RIGHT INTO JOLISET, AT THE SET OF ROBOTS TURN RIGHT INTO JULIUS NYERERE AVE AND AT THE SET OF ROBOT UNDER THE FREEWAY BRIDGES,TURN RIGHT INTO JOHANNES NKOSI STREET.PROCEED ALONG JOHANNES NKOSI STREET AND TURN RIGHT INTO SOLDIERS WAY. PROCEED ALONG SOLDIERS WAY AND TURN RIGHT INTO QUEEN STREET. RONCEED ALONG QUEEN STREET AND TURN RIGHT INTO JOSEPH NDULI STREET. AT THE SET OF ROBOT STURN LEFT INTO JULIUS NYERERE AVE.PROCEED ALONG AND ESTREET AND TURN RIGHT INTO JOLANG SOLDIERS WAY AND TURN RIGHT INTO QUEEN STREET. PROCEED ALONG GUEN STREET AND TURN RIGHT INTO JOSEPH NDULI STREET. AT THE SET OF ROBOTS TURN LEFT INTO JULIUS NYERERE AVE.PROCEED ALONG THIS ROAD INTO MARKET ROAD.AT THE SET OF ROBOTS TURN LEFT INTO DR PIXLEY KA SEME ROAD. AT THE FIRST SET OF ROBOTS, TURN LEFT AND BACK			
12.7	220BHH220BHJ0	00198923 - FROM THEATRE LANE TO S.J SMITH HOSTEL (WE	MA).	
	FROM THEATRE ALNE (RANK 28) INTO DR PIXLEY KA SEME STREET(WEST STREET)THEN LEFT INTO JOSEPH NDULI STREET(RUSSEL STREET).PROCEED ALONG JOSEPH NDULI STREET THEN LEFT INTO JULIUS NYERERE AVE (WARWICK AVE).THEN LEFT INTO MARKET ROAD.RIGHT INTO KHUZIMPI SHEZI ROAD (WARWICK ROAD) TURN INTO TOMATO HALL TO PICK UP PASSENGERS.			
	FROM TOMATO HALL IN MARKET ROAD TURN LEFT INTO DR PIXLEY KA SEME ROAD.AT THE ROBOTS TURN RIGHT INTO KHUZIMPI SHEZI ROAD.PROCEED ALONG THIS ROAD INTO SYDNEY ROAD. TURN LEFT INTO SARNIA ROAD.PROCEED ALONG THIS ROUTE TO JOIN SOLOMON MAHLANGU DRIVE(EDWIN SWALES DRIVE M7E).AT THE FIRST SET OF ROBOTS TURN RIGHT INTO SOUTH COAST ROAD.PROCEED ALONG COAST ROAD INTO CLAIWOOD THEN INTO MOBENI.ALONG SOUTH COAST ROAD YOU'LL COME TO AN ENGEN JABULA SERVICE STATION ON THE RIGHT. AT THIS POINT, MAKE A U TURN AND RETURN BACK.			



transport Department: Transport

Province of KwaZulu-Natal

GAZETTE LGKZNG18-2020-DEC

REGION: ALL

12.8 220BHH220BHL00198924 - THEATRE LANE TO UMHLATHUZANA.

FROM THEATRE LANE (RANK 82)INTO DR PIXLEY KA SEME STREET (WET STREET) THEN LEFT INTO JOSEPH NDULI STREET (RUSSEL STREET) PROCEED ALONG JOSEPH NDULI STREET THEN LEFT INTO JULIUS NYERERE AVE (WARWICK AVE). THEN LEFT INTO MARKET ROAD RIGHT INTO KHUZIMPI SHEZI ROAD (WILLIAMS ROAD) TURN INTO TOMATO HALL TO PICK UP PASSENGERS.

FROM TOMATO HALL IN MARKET ROAD TURN LEFT IN TO DR PIXLEY KA SEME ROAD. PROCEED ALONG THIS ROAD AND TURN RIGHT INTO PARK STREET. PROCEED ALONG PARK STREET AND TURN RIGT INTO THE CHIEF ALBERT LUTHULI SOUTHERN FREEWAY (M4) PROCEED ALONG THIS ROAD AND TAKE THE SOLOMON MAHLANGU DRIVE OFF RAMP. PROCEED ALONG THIS ROUTE TO JOIN SOLOMON MAHLANGU DRIVE (M7W). AT THE SET OF ROBOTS TURN LEFT INTO SOUTH COAST ROAD. PROCEED ALONG SOUTH COAST ROAD INTO CLAIRWOOD. WHEN IN CLAIRWOOD MAKE A U TURN AT THE INTERSECTION OF SOUTH COAST ROAD AND BLAMEY ROAD AND TURN BACK. PROCEED ALONG SOUTH COAST ROAD AND TURN LEFT INTO SEAWARD ROAD. PICK UP PASSENGERS AND PROCEED ALONG THIS ROAD WHICH TURNS INTO UMHLATUZANA ROAD. PROCEED ALONG UMHLATHUZANA ROAD AND TURN LEFT INTO HARDEN ROAD. PROCEED ALONG THIS ROAD WHICH TURNS INTO UMHLATUZANA ROAD. PROCEED ALONG UMHLATHUZANA ROAD AND TURN LEFT INTO HARDEN ROAD. PROCEED ALONG THIS ROAD INTO THE SEAVIEW INDUSTRIAL AREA. THE ROAD WINDS BACK INTO UMHLATHUZANA ROAD. PROCEED TO DROP OFF PASSENGERS AT CO, POUND ROAD AND RETURN TO CONTINUE ALONG THIS ROUTE TOWARDS DEEPDALED ROAD AT DEEPDALE ROAD MAKE A U TURN AND RETURN BACK.

		transport		GAZETTE
Q		Department:		LGKZNG18-2020-DEC
4	ALL SALE	Transport Province of KwaZulu-Natal		REGION: ALL
1)	Application Nun	nber: APP0126266	2)	Gazette Number: LGKZNG18-2020-DEC
3)	Applicant: SA G ID NO. 86121854 Association: FC		4)	Applicant Address: MPHUSHENI AREA ADAMS MISSION AMANZIMTOTI 4126
5)	Existing Licence ID NO. NOT APP	e Holder: NOT APPLICABLE PLICABLE	6)	Existing Licence Holder Address: NOT APPLICABLE
7)	Type of applicat	ion: NEW OPERATING LICENCE	8)	Operating Licence Number: NOTAVAILABLE
9)	Vehicle Type: M	INIBUS	10)	1 X 15 (SEATED) + 0 (STANDING)
11)	Region: NINGIZ	MU 1		
12.1	2206PT21004R0	0051023 - FOLWENI TO DURBAN		
	STARTING POINT ON D994, PASSING DEPARTMENT OF AGRICULTURE, NJAPHA STORE, ZAMAKAHLE STORE, CHARLES SABLEO HIGH SCHOOL, NATHANIEN HP SCHOOL, TURN RIGHT R603, LEFT M35, LEFT OLD MAIN ROAD, INTO JEFFELS ROAD, INTO WILCOX ROAD, PASS TRADE CENTRE, RIGHT R102/PROSPECTO ROAD, LEFT N2, LEFT INTO M4, LEFT MOORE ROAD, RIGHT WARWICK AVENUE, INTO UNIVERSITY AVENUE AND PROCEED TO THE UNIVERSITY CAR PARK RANK.			
	RETURN TRIP. FROM UNIVERSITY AVENUE, TURN RIGHT LANCERS ROAD, LEFT WILLS ROAD, LEFT SYRINGA ROAD, LEFT BEREA ROAD, INTO WEST STREET, RIGHT PARK STREET, INTO M4 / INKOSI ALBERT LUTHULI HIGHWAY, LEFT N2, PASS DURBAN INTERNATIONAL AIRPORT, TURN RIGHT PROSPECTON ROAD, LEFT WILCOX ROAD, INTO JEFFELS ROAD, RIGHT M35, PASSING MALUKAZI TOWNSHIP, AFTER MBHOKODWENI BRIDGE, PICK AND DROP OFF PASSENGERS, LEFT NDABEZITHA ROAD AND RANK AT FOLWENI TAXI RANK.			AN INTERNATIONAL AIRPORT, TURN RIGHT PROSPECTON ROAD,
12.2	2206PT2202JB00051019 - 2. FOLWENI TO JACOBS.			
	FROM FOLWENI TAXI RANK ON NDABEZITHA ROAD, PROCEED ALONG NDABEZITHA ROAD, TURN RIGHT M35, TURN LEFT TO OLD MAIN ROAD, INTO JEFFELS ROAD, INTO WILCOX ROAD, PASS TRADE CENTRE, TURN RIGHT TO PROSPECTON ROAD, TURN LEFT INTO N2, PASS DURBAN INTERNATIONAL AIRPORT, LEFT INTO INKOSI ALBERT LUTHULI HIGHWAY, TURN OFF MEREWENT, RIGHT DURANTA ROAD, TURN LEFT ROAD, RIGHT LERWICK ROAD, LEFT CHAMBERLAIN ROAD, LEFT BLUFF ROAD, TURN RIGHT BLAFOUR ROAD, PROCED STRAIGHT THEN TURN LEFT INTO TEAKWOOD ROAD, INTO JACOBS ROAD, TURN AROUND AT THE M4 INTERCHANGE, BACK ALONG BALFOUR ROAD, RIGHT INTO QUALITY STREET, LEFT M4 / INKOSI ALBERT LUTHULI HIGHWAY, LEFT N2, RIGHT PROSPECTON ROAD, LEFT OLD MAIN ROAD, RIGHT TO JADWAT STREET, INTO ISIPINGO TAXI RANK.			
12.3	2206PT2206MF0	0051020 - 3. FOLWENI TO PROSPECTON.		
	ROAD, TURN RIG ROAD, LEFT OLI	GHT JEFFELS ROAD, INTO JOÝNER ROAD, PASS TOYOTA CO D MAIN ROAD, RIGHT JADWAT STREET, TO AN APPROVED F	OMPANY	D, TURN RIGHT M35, PROCEED ALONG M35, LEFT INTO OLD MAIN , TURN LEFT TO THE AVENUE EAST, TURN RIGHT PROSPECTON ISIPINGO.
12.4	2206PT2209WC00051018 - FOLWENI TO ISIPINGO FROM ISIPINGO RANK ON JADWAT STREET, RIGHT OLD MAIN ROAD, TURN RIGHT TO M35, PROCEED TOWARDS MALUKAZI TOWNSHIP. AFTER PASSING MBHOKODWENI BRIDGE, DROPPING AND PICKING OF PASSENGERS GOING TO FOLWENI, PASSING EMATSHENI AMHLOPHE, NSIMBINI, POLICE STATION, NKONKA RESERVE, DODOZA RESERVE, FOLWENI GARAGE, FOLWENI POLICE STATION, TURN LEFT NDABEZITHA ROAD, INTO FOLWENI TAXI RANK AND RETURN BACK ON THE SAME ROUTE.			
12.5	2206PT2209WC0	00051021 - 4. FOLWENI TO WINKELSPRUIT.		
	ROAD, TURN RIG AMANZIMTOTI, V	GHT INTO KINGSWAY, OVER MBHOKODWENI BRIDGE, PASS	ATHLOI	LEFT OLD MAIN ROAD, TURN RIGHT JEFFELS ROAD, INTO JOYNER VE PARK, KINGSWAY HOSPITAL, PROCEED ALONG R102, PASS I TESTING CENTRE, ALONG R102, BECOMING KINGSWAY, INTO
12.6	2206PT2209WC0	00051022 - 5. GOLOKODO RESERVE TO ISIPINGO		
	M35, PASSING A	TAXI RANK ON JADWAT STREET, TURN RIGHT OLD MAIN R MATSHE AMHLOPHE RESERVE, NKONKA RESERVE, NSIMB LEFT INTO ENHLE HIGH SCHOOL, TURN AROUND AT ANGLI	INI POLI	RN RIGHT M35, PASSING MALUKAZI TOWNSHIP, PROCEED ALONG CE STATION, TURN LEFT GOLOKODO HIGHWAY, PASS GOLOKODO JRCH, RETURN TO ISIPINGO RANK ON THE SAME ROUTE.

		transport Department: Transport		GAZETTE LGKZNG18-2020-DEC REGION: ALL	
4	Application Nun	Province of KwaZulu-Natal	0)	Gazette Number: LGKZNG18-2020-DEC	
1) 3)	Application Nun Applicant: SA G		2) 4)	Applicant Address:	
3)	ID NO. 86121854		4)	ADAMS MISSION AMANZIMTOTI 4126	
5)	Existing Licence ID NO. NOT APP	e Holder: NOT APPLICABLE PLICABLE	6)	Existing Licence Holder Address: NOT APPLICABLE	
7)	Type of applicat	tion: NEW OPERATING LICENCE	8)	Operating Licence Number: NOTAVAILABLE	
9)	Vehicle Type: M	INIBUS	10)	1 X 15 (SEATED) + 0 (STANDING)	
11)	Region: NINGIZI	MU 1			
12.1	 2206PT21004R00051023 - FOLWENI TO DURBAN STARTING POINT ON D994, PASSING DEPARTMENT OF AGRICULTURE, NJAPHA STORE, ZAMAKAHLE STORE, CHARLES SABLEO HIGH SCHOOL, NATHANIEN HP SCHOOL, TURN RIGHT R603, LEFT M35, LEFT OLD MAIN ROAD, INTO JEFFELS ROAD, INTO WILCOX ROAD, PASS TRADE CENTRE, RIGHT R102/PROSPECTO ROAD, LEFT N2, LEFT INTO M4, LEFT MOORE ROAD, RIGHT WARWICK AVENUE, INTO UNIVERSITY AVENUE AND PROCEED TO THE UNIVERSITY CAR PARK RANK. RETURN TRIP. FROM UNIVERSITY AVENUE, TURN RIGHT LANCERS ROAD, LEFT WILLS ROAD, LEFT SYRINGA ROAD, LEFT BEREA ROAD, INTO WEST STREET, RIGHT PARK STREET, INTO M4 / INKOSI ALBERT LUTHULI HIGHWAY, LEFT N2, PASS DURBAN INTERNATIONAL AIRPORT, TURN RIGHT PROSPECTON ROAD, LEFT WILCOX ROAD, INTO JEFFELS ROAD, RIGHT M35, PASSING MALUKAZI TOWNSHIP, AFTER MBHOKODWENI BRIDGE, PICK AND DROOP OFF 				
12.2	PASSENGERS, LEFT NDABEZITHA ROAD AND RANK AT FOLWENI TAXI RANK. 2206PT2202JB00051019 - 2. FOLWENI TO JACOBS.				
	FROM FOLWENI TAXI RANK ON NDABEZITHA ROAD, PROCEED ALONG NDABEZITHA ROAD, TURN RIGHT M35, TURN LEFT TO OLD MAIN ROAD, INTO JEFFELS ROAD, INTO WILCOX ROAD, PASS TRADE CENTRE, TURN RIGHT TO PROSPECTON ROAD, TURN LEFT INTO N2, PASS DURBAN INTERNATIONAL AIRPORT, LEFT INTO INKOSI ALBERT LUTHULI HIGHWAY, TURN OFF MEREWENT, RIGHT DURANTA ROAD, TURN LEFT LANSDOWNE ROAD, RIGHT LERWICK ROAD, LEFT CHAMBERLAIN ROAD, LEFT BLUFF ROAD, TURN RIGHT BLAFOUR ROAD, PROCEED STRAIGHT THEN TURN LEFT INTO TEAKWOOD ROAD, INTO JACOBS ROAD, TURN AROUND AT THE M4 INTERCHANGE, BACK ALONG BALFOUR ROAD, RIGHT INTO QUALITY STREET, LEFT M4 / INKOSI ALBERT LUTHULI HIGHWAY, LEFT N2, RIGHT PROSPECTON ROAD, LEFT OLD MAIN ROAD, RIGHT TO JADWAT STREET, INTO ISIPINGO TAXI RANK.				
12.3	2206PT2206MF0	0051020 - 3. FOLWENI TO PROSPECTON.			
	FROM AN APPROVED TAXI RANK IN FOLWENI, PROCEED ALONG NDABEZITHA ROAD, TURN RIGHT M35, PROCEED ALONG M35, LEFT INTO OLD MAIN ROAD, TURN RIGHT JEFFELS ROAD, INTO JOYNER ROAD, PASS TOYOTA COMPANY, TURN LEFT TO THE AVENUE EAST, TURN RIGHT PROSPECTON ROAD, LEFT OLD MAIN ROAD, RIGHT JADWAT STREET, TO AN APPROVED RANK AT ISIPINGO.				
12.4	2206PT2209WC00051018 - FOLWENI TO ISIPINGO FROM ISIPINGO RANK ON JADWAT STREET, RIGHT OLD MAIN ROAD, TURN RIGHT TO M35, PROCEED TOWARDS MALUKAZI TOWNSHIP. AFTER PASSING MBHOKODWENI BRIDGE, DROPPING AND PICKING OF PASSENGERS GOING TO FOLWENI, PASSING EMATSHENI AMHLOPHE, NSIMBINI, POLICE STATION, NKONKA RESERVE, DODOZA RESERVE, FOLWENI GARAGE, FOLWENI POLICE STATION, TURN LEFT NDABEZITHA ROAD, INTO FOLWENI TAXI RANK AND RETURN BACK ON THE SAME ROUTE.				
12.5	2206PT2209WC00051021 - 4. FOLWENI TO WINKELSPRUIT. FROM FOLWENI TAXI RANK, PROCEED ALONG NDABEZITHA ROAD, RIGHT TO M35, LEFT OLD MAIN ROAD, TURN RIGHT JEFFELS ROAD, INTO JOYNER ROAD, TURN RIGHT INTO KINGSWAY, OVER MBHOKODWENI BRIDGE, PASS ATHLONE PARK, KINGSWAY HOSPITAL, PROCEED ALONG R102, PASS AMANZIMTOTI, WARNER BEACH, DOONSIDE, TURN AROUND AT THE WINKELSPRUIT TESTING CENTRE, ALONG R102, BECOMING KINGSWAY, INTO PROSPECTON ROAD, LEFT OLD MAIN ROAD, RIGHT JADWAT STREET INTO RANK.				
12.6					

		transport		GAZETTE	
2		Department:		LGKZNG18-2020-DEC	
4		Transport Province of KwaZulu-Natal		REGION: ALL	
1)	Application Num	nber: APP0126269	2)	Gazette Number: LGKZNG18-2020-DEC	
3)	Applicant: SA G ID NO. 86121854 Association: FC		4)	Applicant Address: MPHUSHENI AREA ADAMS MISSION AMANZIMTOTI 4126	
5)	Existing Licence ID NO. NOT APP	e Holder: NOT APPLICABLE PLICABLE	6)	Existing Licence Holder Address: NOT APPLICABLE	
7)	Type of applicat	ion: NEW OPERATING LICENCE	8)	Operating Licence Number: NOTAVAILABLE	
9)	Vehicle Type: M	INIBUS	10)	1 X 15 (SEATED) + 0 (STANDING)	
11)	Region: NINGIZ	MU 1			
12.1	2206PT21004R0	0051023 - FOLWENI TO DURBAN			
	STARTING POINT ON D994, PASSING DEPARTMENT OF AGRICULTURE, NJAPHA STORE, ZAMAKAHLE STORE, CHARLES SABLEO HIGH SCHOOL, NATHANIEN HP SCHOOL, TURN RIGHT R603, LEFT M35, LEFT OLD MAIN ROAD, INTO JEFFELS ROAD, INTO WILCOX ROAD, PASS TRADE CENTRE, RIGHT R102/PROSPECTO ROAD, LEFT N2, LEFT INTO M4, LEFT MOORE ROAD, RIGHT WARWICK AVENUE, INTO UNIVERSITY AVENUE AND PROCEED TO THE UNIVERSITY CAR PARK RANK.				
	RETURN TRIP.				
	PARK STREET, I LEFT WILCOX R	ITY AVENUE, TURN RIGHT LANCERS ROAD, LEFT WILLS RO. NTO M4 / INKOSI ALBERT LUTHULI HIGHWAY, LEFT N2, PAS: OAD, INTO JEFFELS ROAD, RIGHT M35, PASSING MALUKAZI LEFT NDABEZITHA ROAD AND RANK AT FOLWENI TAXI RANK	S DURB	F SYRINGA ROAD, LEFT BEREA ROAD, INTO WEST STREET, RIGHT NI INTERNATIONAL AIRPORT, TURN RIGHT PROSPECTON ROAD, HIP, AFTER MBHOKODWENI BRIDGE, PICK AND DROP OFF	
12.2	2206PT2202JB00051019 - 2. FOLWENI TO JACOBS.				
	FROM FOLWENI TAXI RANK ON NDABEZITHA ROAD, PROCEED ALONG NDABEZITHA ROAD, TURN RIGHT M35, TURN LEFT TO OLD MAIN ROAD, INTO JEFFELS ROAD, INTO WILCOX ROAD, PASS TRADE CENTRE, TURN RIGHT TO PROSPECTON ROAD, TURN LEFT INTO N2, PASS DURBAN INTERNATIONAL AIRPORT, LEFT INTO INKOSI ALBERT LUTHULI HIGHWAY, TURN OFF MEREWENT, RIGHT DURANTA ROAD, TURN LEFT LANSDOWNE ROAD, RIGHT LERWICK ROAD, LEFT CHAMBERLAIN ROAD, LEFT BLUFF ROAD, TURN RIGHT BLAFOUR ROAD, PROCEED STRAIGHT THEN TURN LEFT INTO TEAKWOOD ROAD, INTO JACOBS ROAD, TURN AROUND AT THE M4 INTERCHANGE, BACK ALONG BALFOUR ROAD, RIGHT INTO QUALITY STREET, LEFT M4 / INKOSI ALBERT LUTHULI HIGHWAY, LEFT N2, RIGHT PROSPECTON ROAD, LEFT OLD MAIN ROAD, RIGHT TO JADWAT STREET, INTO ISIPINGO TAXI RANK.				
12.3	2206PT2206MF0	0051020 - 3. FOLWENI TO PROSPECTON.			
	FROM AN APPROVED TAXI RANK IN FOLWENI, PROCEED ALONG NDABEZITHA ROAD, TURN RIGHT M35, PROCEED ALONG M35, LEFT INTO OLD MAIN ROAD, TURN RIGHT JEFFELS ROAD, INTO JOYNER ROAD, PASS TOYOTA COMPANY, TURN LEFT TO THE AVENUE EAST, TURN RIGHT PROSPECTON ROAD, LEFT OLD MAIN ROAD, RIGHT JADWAT STREET, TO AN APPROVED RANK AT ISIPINGO.				
12.4	FROM ISIPINGO PASSING MBHO POLICE STATIO	0051018 - FOLWENI TO ISIPINGO RANK ON JADWAT STREET, RIGHT OLD MAIN ROAD, TURN KODWENI BRIDGE, DROPPING AND PICKING OF PASSENGE N, NKONKA RESERVE, DODOZA RESERVE, FOLWENI GARAG RANK AND RETURN BACK ON THE SAME ROUTE.	RS GOII	O M35, PROCEED TOWARDS MALUKAZI TOWNSHIP. AFTER IG TO FOLWENI, PASSING EMATSHENI AMHLOPHE, NSIMBINI, VENI POLICE STATION, TURN LEFT NDABEZITHA ROAD, INTO	
12.5	2206PT2209WC0	00051021 - 4. FOLWENI TO WINKELSPRUIT.			
	ROAD, TURN RIG AMANZIMTOTI, V	GHT INTO KÍNGSWAY, OVER MBHOKODWENI BRIDGE, PASS	ATHLO	LEFT OLD MAIN ROAD, TURN RIGHT JEFFELS ROAD, INTO JOYNER NE PARK, KINGSWAY HOSPITAL, PROCEED ALONG R102, PASS T TESTING CENTRE, ALONG R102, BECOMING KINGSWAY, INTO	
12.6	2206PT2209WC0	00051022 - 5. GOLOKODO RESERVE TO ISIPINGO			
	M35, PASSING A		INI POLI	RN RIGHT M35, PASSING MALUKAZI TOWNSHIP, PROCEED ALONG CE STATION, TURN LEFT GOLOKODO HIGHWAY, PASS GOLOKODO URCH, RETURN TO ISIPINGO RANK ON THE SAME ROUTE.	

		transport Department: Transport Province of KwaZulu-Natal		GAZETTE LGKZNG18-2020-DEC REGION: ALL
1)	Application Nun	nber: APP0126271	2)	Gazette Number: LGKZNG18-2020-DEC
3)	Applicant: SA G ID NO. 86121854	UMEDE	4)	Applicant Address: MPHUSHENI AREA ADAMS MISSION AMANZIMTOTI 4126
5)	Existing Licence ID NO. NOT APP	e Holder: NOT APPLICABLE PLICABLE	6)	Existing Licence Holder Address: NOT APPLICABLE
7)	Type of applicat	tion: NEW OPERATING LICENCE	8)	Operating Licence Number: NOTAVAILABLE
9)	Vehicle Type: M	INIBUS	10)	1 X 15 (SEATED) + 0 (STANDING)
11)	Region: NINGIZ	MU 1		
12.1	 12.1 2206PT21004R00051023 - FOLWENI TO DURBAN STARTING POINT ON D994, PASSING DEPARTMENT OF AGRICULTURE, NJAPHA STORE, ZAMAKAHLE STORE, CHARLES SABLEO HIGH SCHOOL, NATHANIEN HP SCHOOL, TURN RIGHT R603, LEFT M35, LEFT OLD MAIN ROAD, INTO JEFFELS ROAD, INTO WILCOX ROAD, PASS TRADE CENTRE, RIGHT R102/PROSPECTO ROAD, LEFT N2, LEFT INTO M4, LEFT MOORE ROAD, RIGHT WARWICK AVENUE, INTO UNIVERSITY AVENUE AND PROCEED TO THE UNIVERSITY CAR PARK RANK. RETURN TRIP. FROM UNIVERSITY AVENUE, TURN RIGHT LANCERS ROAD, LEFT WILLS ROAD, LEFT SYRINGA ROAD, LEFT BEREA ROAD, INTO WEST STREET, RIGHT PARK STREET, INTO M4 / INKOSI ALBERT LUTHULI HIGHWAY, LEFT N2, PASS DURBAN INTERNATIONAL AIRPORT, TURN RIGHT PROSPECTON ROAD, LEFT WILCOX ROAD, INTO JEFFELS ROAD, RIGHT M35, PASSING MALUKAZI TOWNSHIP, AFTER MBHOKODWENI BRIDGE, PICK AND DROP OFF 			
12.2	PASSENGERS, LEFT NDABEZITHA ROAD AND RANK AT FOLWENI TAXI RANK. 2206PT2202JB00051019 - 2. FOLWENI TO JACOBS. FROM FOLWENI TAXI RANK ON NDABEZITHA ROAD, PROCEED ALONG NDABEZITHA ROAD, TURN RIGHT M35, TURN LEFT TO OLD MAIN ROAD, INTO JEFFELS ROAD, INTO WILCOX ROAD, PASS TRADE CENTRE, TURN RIGHT TO PROSPECTON ROAD, TURN LEFT INTO N2, PASS DURBAN INTERNATIONAL AIRPORT, LEFT INTO INKOSI ALBERT LUTHULI HIGHWAY, TURN OFF MEREWENT, RIGHT DURANTA ROAD, TURN LEFT LANSDOWNE ROAD, RIGHT LERWICK ROAD, LEFT CHAMBERLAIN ROAD, LEFT BLUFF ROAD, TURN RIGHT BLAFOUR ROAD, PROCEED STRAIGHT THEN TURN LEFT INTO TEAKWOOD ROAD, INTO JACOBS ROAD, TURN AROUND AT THE M4 INTERCHANGE, BACK ALONG BALFOUR ROAD, RIGHT INTO QUALITY STREET, LEFT M4 / INKOSI ALBERT LUTHULI HIGHWAY, LEFT N2, RIGHT PROSPECTON ROAD, LEFT OLD MAIN ROAD, RIGHT TO JADWAT STREET, INT ISIPINGO TAXI RANK.			
12.3	FROM AN APPR ROAD, TURN RIC		MPANY	D, TURN RIGHT M35, PROCEED ALONG M35, LEFT INTO OLD MAIN , TURN LEFT TO THE AVENUE EAST, TURN RIGHT PROSPECTON ISIPINGO.
12.4	FROM ISIPINGO PASSING MBHO POLICE STATIO	00051018 - FOLWENI TO ISIPINGO RANK ON JADWAT STREET, RIGHT OLD MAIN ROAD, TURN I KODWENI BRIDGE, DROPPING AND PICKING OF PASSENGEI N, NKONKA RESERVE, DODOZA RESERVE, FOLWENI GARAG RANK AND RETURN BACK ON THE SAME ROUTE.	RS GOIN	O M35, PROCEED TOWARDS MALUKAZI TOWNSHIP. AFTER IG TO FOLWENI, PASSING EMATSHENI AMHLOPHE, NSIMBINI, VENI POLICE STATION, TURN LEFT NDABEZITHA ROAD, INTO
12.5	FROM FOLWENI ROAD, TURN RIG AMANZIMTOTI, N	GHT INTO KINGSWAY, OVER MBHOKODWENI BRIDGE, PASS	ATHLO	LEFT OLD MAIN ROAD, TURN RIGHT JEFFELS ROAD, INTO JOYNER NE PARK, KINGSWAY HOSPITAL, PROCEED ALONG R102, PASS I TESTING CENTRE, ALONG R102, BECOMING KINGSWAY, INTO
12.6	FROM ISIPINGO M35, PASSING A		NI POLI	RN RIGHT M35, PASSING MALUKAZI TOWNSHIP, PROCEED ALONG 2E STATION, TURN LEFT GOLOKODO HIGHWAY, PASS GOLOKODO JRCH, RETURN TO ISIPINGO RANK ON THE SAME ROUTE.

		transport		GAZETTE	
9		Department:		LGKZNG18-2020-DEC	
Ę		Transport Province of KwaZulu-Natal		REGION: ALL	
1)	Application Nur	nber: APP0126273	2)	Gazette Number: LGKZNG18-2020-DEC	
3)	Applicant: MB C ID NO. 71030557 Association: DU		4)	Applicant Address: G 1216 TSITSI MASHININI ROAD UMLAZI T/SHIP DURBAN KWA-ZULU NATAL 4066	
5)	Existing Licence ID NO. NOT APF	e Holder: NOT APPLICABLE PLICABLE	6)	Existing Licence Holder Address: NOT APPLICABLE	
7)	Type of applicat	tion: NEW OPERATING LICENCE	8)	Operating Licence Number: NOTAVAILABLE	
9)	Vehicle Type: M		10)	1 X 15 (SEATED) + 0 (STANDING)	
11)	Region: DURBA	N CENTRAL			
12.1		0047273 - DURBAN METRO TO REDHILL POST OFFICE DHILL VIA ALICE STREET, RUSSEL STREET, UMGENI R	OAD		
12.2		0047274 - DURBAN METRO TO REDHILL POST OFFICE DHILL VIA ALICE STREET, RUSSEL STREET, UMGENI R	OAD		
12.3					
12.4					
12.5	FROM THEATRE PROCEED ALON		ERERE AVE (THEN LEFT INTO JOSEPH NDULI STREET(RUSSEL STREET). WARWICK AVE)THEN LEFT INTO MARKET ROAD. RIGHT INTO ISSENGERS.	
	FROM TOMATO HALL IN MARKET ROAD TURN LEFT INTO DR PIXLEY KA SEME ROAD. TURN RIGHT INTO KHUZIMPI SHEZI ROAD. AT THE SECOND SET OF ROBOTS TURN RIGHT AND PROCEED TOWARDS MARGARET MNCADI AVENUE. AT THE ROBOTS UNDER THE M4 SOUTHERN FREEWAY TURN RIGHT INTO MAYDON ROAD. PROCEED ALONG THIS ROAD AND AT THE SPLIT JUNCTION PROCEED ALONG JOHNSTONE ROAD AND TURN RIGHT INTO CRABTREE ROAD. PROCEED ALONG THIS ROAD AND AT THE INTERSECTION OF SOUTH COAST ROAD A ND SOLOMON MAHLANGU DRIVE TURN RIGHT INTO MAYDON COAD. PROCEED ALONG THIS ROAD AND AT THE INTERSECTION OF SOUTH COAST ROAD A ND SOLOMON MAHLANGU DRIVE TURN RIGHT AND RETURN.				
12.6	220BHH220BHI0	0198922 - THEATRE LANE TO SETTLERS'S NURSES HO	ME (HUTCHIN	ISON ROAD).	
	A. FROM THEATRE LANE (RANK 82)INTO DR PIXLEY KA SEME STREET WEST STREET THEN LEFT INTO JOSEPH NDULI STREET (RUSSELSTREET).PROCEED ALONG JOSEPH NDULI STREET THEN LEFT INTO JULIUS NYERERE AVE(WARWICK AVE).THEN LEFT INTO MARKET ROAD. RIGHT INTO KHUZIMPI SHEZI ROAD(WILLIAMS ROAD).TURN INTO TOMATO HALL TO PICK UP PASSENGERS.FROM TOMATO HALL IN MARKET ROAD. TURN LEFT INTO DR PIXLEY KA SEME STREET. AT THE FIRST SET OF ROBOTS,TURN RIGHT INTO KHUZIMPI SHEZI ROAD PROCEED ALONG KHUZIMPI SHEZI ROAD. AT THE STOP STREET. AT THE FIRST SET OF ROBOTS,TURN RIGHT INTO KHUZIMPI SHEZI ROAD. PROCEED ALONG KHUZIMPI SHEZI ROAD. AT THE STOP STREET TURN LEFT INTO BARTLE ROAD.THEN TURN RIGHT INTO FARIMOND ROAD. GO UP FARIMOND ROAD WHICH TURNS INTO HILLIER ROAD. AT THE STOP STREET TURN LEFT INTO BARTLE ROAD.THEN TURN RIGHT INTO DIRK UYS STREET. PROCEED ALONG THIS ROAD WHICH TURNS INTO HUTCHINSON ROAD INTO SETGTLER'S NURSES HOME. AT THIS POINT, MAKE A TURN AND RETURN. AS YOU GO DOWN HILLIER ROAD TURN LEFT AT THE ROBOTS INTO UMBILO ROAD. PROCEED ALONG MAGWAZA MAPHALALA STREET, INTO JULIUS NYERERE AVE (WARWICK AVE) PROCEED ALONG KON A THE SET OF ROBOTS THE THE ROAD.THE THE ROAD.THE STOP STREET ROUTE AND PROCEED ALONG MAGWAZA MAPHALALA STREET, INTO JULIUS NYERERE AVE (WARWICK AVE) PROCEED ALONG JULIUS NYERERE AVE AND A THE SET OF ROBOT NUDER THE FREEWAY BRIDGES, TURN RIGHT INTO JOHANNES NKOSI STREET.PROCEED ALONG JULIUS NYERERE AVE AND A THE SET OF ROBOT NUDER THE FREEWAY BRIDGES, TURN IGHT INTO JOHANNES NKOSI STREET.PROCEED ALONG JULIUS NYERERE AVE AND A THE SET OF ROBOT NUDER THE FREEWAY BRIDGES, TURN RIGHT INTO JOHANNES NKOSI STREET AND TURN RIGHT INTO JOSEPH NDULI STREET. AT THE SET OF ROBOTS TURN RIGHT INTO JOHANNES NKOSI STREET.PROCEED ALONG QUEEN STREET AND TURN RIGHT INTO JOSEPH NDULI STREET. AT THE SET OF ROBOTS TURN RIGHT INTO JOHANNES NKOSI STREET.PROCEED ALONG QUEEN STREET AND TURN RIGHT INTO JOSEPH NDULI STREET. AT THE SET OF ROBOTS TURN LEFT INTO MARKET ROAD.AT THE SET OF ROBOTS TURN LEFT INTO DR PIXLEY KA SEME ROAD. AT THE FIRS				
12.7		00198923 - FROM THEATRE LANE TO S.J SMITH HOSTEL	. ,		
	STREET).PROCE	EALNE (RANK 28) INTO DR PIXLEY KA SEME STREET(WI EED ALONG JOSEPH NDULI STREET THEN LEFT INTO JI SHEZI ROAD (WARWICK ROAD) TURN INTO TOMATO H/	ULIUS NYERÉ	RE AVE (WARWICK AVE). THEN LEFT INTO MARKET ROAD. RIGHT	
	ROAD.PROCEEL MAHLANGU DRI COAST ROAD IN	VE(EDWIN SWALES DRIVE M7E).AT THE FIRST SET OF	INTO SARNIA ROBOTS TUR	D.AT THE ROBOTS TURN RIGHT INTO KHUZIMPI SHEZI ROAD.PROCEED ALONG THIS ROUTE TO JOIN SOLOMON IN RIGHT INTO SOUTH COAST ROAD.PROCEED ALONG SOUTH JU'LL COME TO AN ENGEN JABULA SERVICE STATION ON THE	



transport Department: Transport

Province of KwaZulu-Natal

GAZETTE LGKZNG18-2020-DEC

REGION: ALL

12.8 220BHH220BHL00198924 - THEATRE LANE TO UMHLATHUZANA.

FROM THEATRE LANE (RANK 82)INTO DR PIXLEY KA SEME STREET (WET STREET) THEN LEFT INTO JOSEPH NDULI STREET (RUSSEL STREET) PROCEED ALONG JOSEPH NDULI STREET THEN LEFT INTO JULIUS NYERERE AVE (WARWICK AVE). THEN LEFT INTO MARKET ROAD RIGHT INTO KHUZIMPI SHEZI ROAD (WILLIAMS ROAD) TURN INTO TOMATO HALL TO PICK UP PASSENGERS.

FROM TOMATO HALL IN MARKET ROAD TURN LEFT IN TO DR PIXLEY KA SEME ROAD. PROCEED ALONG THIS ROAD AND TURN RIGHT INTO PARK STREET. PROCEED ALONG PARK STREET AND TURN RIGT INTO THE CHIEF ALBERT LUTHULI SOUTHERN FREEWAY (M4) PROCEED ALONG THIS ROAD AND TAKE THE SOLOMON MAHLANGU DRIVE OFF RAMP. PROCEED ALONG THIS ROUTE TO JOIN SOLOMON MAHLANGU DRIVE (M7W). AT THE SET OF ROBOTS TURN LEFT INTO SOUTH COAST ROAD. PROCEED ALONG SOUTH COAST ROAD INTO CLAIRWOOD. WHEN IN CLAIRWOOD MAKE A U TURN AT THE INTERSECTION OF SOUTH COAST ROAD AND BLAMEY ROAD AND TURN BACK. PROCEED ALONG SOUTH COAST ROAD AND TURN LEFT INTO SEAWARD ROAD. PICK UP PASSENGERS AND PROCEED ALONG THIS ROAD WHICH TURNS INTO UMHLATUZANA ROAD. PROCEED ALONG UMHLATHUZANA ROAD AND TURN LEFT INTO HARDEN ROAD. PROCEED ALONG THIS ROAD WHICH TURNS INTO UMHLATUZANA ROAD. PROCEED ALONG UMHLATHUZANA ROAD AND TURN LEFT INTO HARDEN ROAD. PROCEED ALONG THIS ROAD INTO THE SEAVIEW INDUSTRIAL AREA. THE ROAD WINDS BACK INTO UMHLATHUZANA ROAD. PROCEED TO DROP OFF PASSENGERS AT CO, POUND ROAD AND RETURN TO CONTINUE ALONG THIS ROUTE TOWARDS DEEPDALED ROAD AT DEEPDALE ROAD MAKE A U TURN AND RETURN BACK.

		transport Department: Transport Province of KwaZulu-Natal		GAZETTE LGKZNG18-2020-DEC REGION: ALL
1)	Application Nun	nber: APP0126274	2)	Gazette Number: LGKZNG18-2020-DEC
3)	Applicant: MJ M ID NO. 83033154 Association: DC		4)	Applicant Address: HOUSE NO 010205 CHARLOTTEDALE 4450
5)	Existing Licence ID NO. NOT APP	e Holder: NOT APPLICABLE LICABLE	6)	Existing Licence Holder Address: NOT APPLICABLE
7)	Type of applicat	ion: NEW OPERATING LICENCE	8)	Operating Licence Number: NOTAVAILABLE
9)	Vehicle Type: M	INIBUS	10)	1 X 15 (SEATED) + 0 (STANDING)
11)	Region: ILEMBE			
12.1	BALLITO VIA SHA FROM BALLITO I UMHLALI,SHAKA	0047557 - SHAKASKRAAL - TONGAAT AKASKRAAL TO TONGAAT BUSINESS PARK TAXI RANK (PICK UP PASSENGERS) JC HIEAD, COMPENSATION AND FRASERS AND DROPPING SERS,SHAKASHEAD,COMPENSATION ,UMHLALI, SHAKA	OFF IN TOW	N CENTRE AT TONGAAT TAXI RANK AND RETURN ALONG SAME
12.2	FROM BALLITO I OCEAN DRIVE, S TOWNSHIP,GLEI	SHEFFIELD DRIVE, MR474, N2 TO SHAKA'S HEAD, R102, UI	MHLALI VILLA	LIITO DRIVE, COMPENSATION BEACH ROAD, DOLPHIN CRESCENT, IGE,R102 TO SHAKA KRAAL, NKOBONGO 2 TO STANGER TOWN CENTRE AND RETURN ALONG SAME ROUTE
12.3	FROM BALLITO I BALLITO DRIVE,			AN DRIVE, DOLPHIN CRESCENT, COMPENSATION BEACH ROAD, N HIGHWAY TO TONGAAT TOWN CENTRE FOR DROP OFF AND
12.4	FROM BALLITO)047561 - BALLITO TO DURBAN BUSINESS PARK TAXI RANK,PICK UP,ALONG M4 SOUTH D BALLITO BUSINESS PARK.	I,ZIMBALI (PI	CK UP) TO DURBAN CITY CENTRE PICK UP AND RETURN ALONG
12.5			WA ROAD,R3	4, TO "A" TAXI RANK DROPPING OFF ONLY AND RETURN EMPTY TO
12.6	2206LS2206LS00	0047564 - BALLITO TO DRIEFONTEIN		
		BUSINESS PARK TAXI RANK, PICK UP,SHAKASKRAAL T/ D BALLITO BUSINESS PARK TAXI RANK.	AXI RANK TO	DRIEFONTEIN (DROP OFF AND PICK UP) AND RETURN ALONG
12.7	FROM BALLITO I	0047565 - BALLITO TO GLENDALE BUSINESS PARK,PICKING UP AND DROPPING OFF ALOI SAME ROUTE TO BALLITO BUSINESS PARK PICKING U		ASHEAD, UMHLALI, BHIDAKHONA PRIMARY, GLENDALE SAPS AND NG OFF ALONG THE ROAD.

		transport		
2		transport Department:		GAZETTE LGKZNG18-2020-DEC
		Transport		REGION: ALL
	SUME SUME	Province of KwaZulu-Natal		ALGION. ALL
1)		nber: APP0126278	2)	Gazette Number: LGKZNG18-2020-DEC
3)	Applicant: M M I ID NO. 74112953 Association: UN		4)	Applicant Address: E639 SBUSISO MDAKANE ROAD UMLAZI 4066
5)	Existing Licence ID NO. NOT APP	e Holder: NOT APPLICABLE PLICABLE	6)	Existing Licence Holder Address: NOT APPLICABLE
7)	Type of applicat	ion: NEW OPERATING LICENCE	8)	Operating Licence Number: NOTAVAILABLE
9)	Vehicle Type: M	INIBUS	10)	1 X 15 (SEATED) + 0 (STANDING)
11)	Region: NINGIZI	MU 2		
12.1	FROM APPROVE MDAKANE ROAD LEFT TO APPRO) BECOMING ROAD R1902, PICK AND 'DROP, TURN LEFT IN	TO PRINC H LANE, 1	E ROAD, TURN LEFT INTO KING DINGANE LEFT INTO SIBUSISO CE MCWAYIZENI AND TURN LEFT INTO ISIPINGO OLD MAIN ROAD TURN RIGHT INTO NWABI ROAD BACK TO ISIPINGO OLD MAIN E.
12.2		048885 - CHARTER SERVICE IORTH TAXI RANK TO POINTS WITHIN THE PROVINCE OF K	WAZULU	NATAL AND RETURN. (NB ONLY FOR INDEFINITE PERMITS / OL)
12.3	SUCH PURPOSE ASSOCIATION S IS NOT PERMITT HAVING ENTERE THE PICKING UF THE BOARD.5. A OCCUPY THE R/	532. NO PICK UP OF PASSENGERS WILL BE EFFECTED IN A AVE PASSENGERS WHO ARE BEING CONVEYED DIRECTLY "ED WITHOUT THE WRITTEN PERMISSION OF THE LANDLO ED INTO AN AGREEMENT WITH OTHER OPERATORS ON A (P OR SETTING DOWN OF PASSENGERS ON SUCH ROUTE IS IT RANKS, WHETHER ON STREET OR OFF STREET, ONLY T	AREAS WH (TO THE (RD, A CO COMMON S NOT PE (HE TAXIS (CKING UI	D DROPPED OFF IN AREAS DESIGNATED BY THE MUNICIPALITY FOR HICH DO NOT FALL UNDER THE JURISDICTION OF THE STARTING POINT3. ENTRY OR RANKING ON PRIVATE PROPERTY PY OF WHICH MUST BE SUPPLIED TO THE BOARD.4. WITHOUT I ROUTE AS CONTEMPLATED SECTION 88(2)(B) OF ACT 22 OF 2000, RMITTED. A COPY OF SUCH AGREEMENT MUST BE SUPPLIED TO S THAT CAN BE ACCOMMODATED IN THE DEMARCATED AREA MAY P OR SETTING DOWN DOWN OF PASSENGERS PERMITTED ON
12.4	FROM APPROVE DINGANE LEFT S MSHIYENI MEMO TURN LEFT INTO	SIBUSISO MDAKANE ROAD BECOMING ROAD R1902 PICK 'N DRIAL HOSPITAL TURN LEFT TO R102 UMBILO ROAD, BERE D M13 AND TURN LEFT INTO RICHMOND ROAD, TURN RIGH DA ROAD TO APPROVED TAXI STOP IN SWANFIELD ROAD, '	n drop t A road / It into ai	LEFT KING DINGANE BORABORA TURN AROUND BACK TO KING FURN LEFT MANGOSUTHU HIGHWAY PICK 'N DROP PRINCE AND PROCEED INTO AND ALONG THE WESTERN FREEWAY (N3) LEXANDRA ROAD, CLARK ROAD RIGHT INTO MOSS ROAD RIGHT D, AND RETURN ALONG THE SAME ROUTE TO UMLAZI NORTH TAXI
12.5	FROM APPROVE BACK INTO KING TURN LEFT INTO	DINGANE LEFT INTO SIBUSISO MDAKANE ROAD BECOMI	IE ROAD NG ROAD D, TURN I	TURN LEFT KING DINGANE, BORABORA ROAD TURN AROUND) R1902 PICK 'N DROP, TURN LEFT INTO PRINCE MCWAHYENZI AND RIGHT INTO R102 TURN LEFT INTO PROSPECTION INDUSTRIAL
12.6	2202IR239IVY000	048878 - UMLAZI TO QUEEN STREET		
	KING DINGANE, MSHIYENI MEMO WARWICK AVEN STREET, RIGHT	LEFT INTO SIBUSISO MDAKANE ROAD R1902 PICK N' DRO DRIAL HOSPITAL, BACK TO MANGOSUTHU HIGHWAY, LEFT IUE, TURN RIGHT TO WEST STREET DROP PASSENGERS A	P LEFT IN INTO R10 LONG WI	ROAD LEFT INTO KING DINGANE BORABORA TURN AROUND TO NTO MANGOSUTHU HIGH WAY PICK 'N DROP LEFT INTO PRINCE 02, RIGHT INTO M4, LEFT INTO MOORE ROAD RIGHT INTO EST STREET RIGHT INTO POINT ROAD RIGHT INTO FISHER FIELD STREET, LEFT INTO QUEEN STREET TAXI RANK AND
	OR			
		TREET, RIGHT INTO RUSSELL STREET, LEFT INTO LEOPOL ARKET, AND PROCEED TO THE TAXI RANK.	D STREE	ET, LEFT INTO MARKET ROAD, INTO THE SERVICE ROAD BEHIND
	RETURN			
				POLD STREET, LEFT INTO MARKET ROAD, INTO WILLIAMS ROAD, CEED TO UMLAZI ALONG THE FORWARD ROUTE IN REVERSE.
	LUTHULI FREEW		D ROUTE	AMS ROAD, LEFT INTO MOORE ROAD, INTO INKOSI ALBERT IN REVERSE NB:NO PICKING UP OF PASSENGERS IN THE CBD ON
12.7	2202IR239QA300	0048879 - UMLAZI- DALTON ROAD (INANDA NU).		
	INTO SIBUSISO I SARNIA ROAD P STOP IN DALTOI RETURN.	MDAKANE ROAD BECOMING ROAD R1902, PICK 'N DROP, J ASS ROSSBURGH, RIGHT TURN UMBILO ROAD RIGHT TUR N ROAD.	OINING Ś IN GALE S	LEFT INTO KING DINGANE, BORABORA TURN TO KING DINGANE SOUTH COAST ROAD, EDWIN SWALES VC DRIVE, M7 RIGHT INTO STREET TURN RIGHT INTO DALTON ROAD TO APPROVED TAXI
	RIGHT INTO SOU		IGHT INTO	FO SARNIA, UMBILO ROAD, INTO EDWIN SWALES VC DRIVE (M7), O ROAD 1902 INTO SIBUSISO MDAKANE AND PROCEED AS PER SIDE.

ð		transport Department:		GAZETTE LGKZNG18-2020-DEC
4		Transport Province of KwaZulu-Natal		REGION: ALL
1)	Application Nur	nber: APP0126284	2)	Gazette Number: LGKZNG18-2020-DEC
3)	Applicant: MC 0 ID NO. 77072754 Association: TS		4)	Applicant Address: PO BOX 13014 KWANDENGEZI 3607
5)	Existing Licenc ID NO. NOT APP	e Holder: NOT APPLICABLE PLICABLE	6)	Existing Licence Holder Address: NOT APPLICABLE
7)	Type of application	tion: NEW OPERATING LICENCE	8)	Operating Licence Number: NOTAVAILABLE
9)	Vehicle Type: N	IINIBUS	10)	1 X 13 (SEATED) + 0 (STANDING)
11)	Region: DURBA	N WEST		
12.1	USING THE SAM N3 FREEWAY TO ROAD AND TUR RETURN FROM PROCEED ALON	OWARDS DURBAN, DRIVE ALONG N3 AND TURN I N LEFT INTO LANCERS ROAD THEN RIGHT INTO RANK 107 ALONG WARWICK AVENUE AND TURN	AD THEN LEFT AGAII LEFT INTO BEREA R WILLS ROAD AND LE I LEFT INTO CANNOM	N INTO RICHMOND ROAD (M1), RIGHT TURN INTO AN ON RAMP TO OAD NORTH, RIGHT INTO BOTANIC GARDENS, LEFT INTO BEREA EFT INTO WARWICK AVENUE AND PARK IN RANK NO.107. VGATE ROAD, RIGHT JOINING AN ON RAMP INTO N3 FREEWAY. ND DRIVE BACK TO THE STARTING POINT USING THE SAME
12.2	2206R121004R0	0049305 - CHARTER SERVICE		
12.3		ERVICES FROM TSHELIMNYAMA TAXI RANK TO I 0049306 - CONDITIONS:	POINTS WITHIN KWA	AZULU-NATAL AND RETURN.
12.4	2.NO PICK UP O PASSENGERS V 3).PASSENGERS V 4).ENTRY OR FX MUST BE SUPPI 5).WITHOUT HA ACT 22 OF 2000, SUPPLIED TO T 6).AT RANKS, W RANK. EXCESS 7.RANK PERMIT PRODUCED IN PARTI PARTICU 8.THE ALLOCAT GOOD FAITH AN CONFLICT DUE ERROR. IN SUC 9.THE VEHICLE	F PASSENGERS WILL BE EFFECTED IN AREAS W VHO ARE BEING CONVEYED DIRECTLY TO THE S SMAY BE PICK UP AND SET DOWN ONLY AT DES ANKING ON PRIVATE PROPERTY IS NOT PERMIT- LIED TO THE BOARD. VING ENTERED INTO AN AGREEMENT WITH OTH THE PICKING UP OR SETTING OF PASSENGERS HE BOARD. HETHER ON-STREET OR OFF-STREET, ONLY THI VEHICLES MUST HOLD ELSEWHERE. S OR LETTERS OF AUTHORITY MUST BE IN RESPECT OF ALL RANKS IN MUNICIPAL AREA CULAR MAJOR TOWNS AND CITIES AND IN ILAR INTER-PROVINCIAL DESTINATIONS. ION OF ANY ROUTE OR PORTION OF A ROUTE IS ID THAT SUCH ROUTE WILL BE INVALID SHOULD	VHICH DO NOT FALL STARTING POINT. SIGANTED TAXI RANN TED WITHOUT THE V IER OPERATORS ON ON SUCH ROUTE IS E TAXIS THAT CAN E S, S SUBJECT TO THE C OR TRANSPIRE THA' DRRECT OR FALSE II E RETURNED TO THE	
12.4	FROM TSHELIM LEFT AGAIN INT	NYAMA TAXI RANK DRIVE ALONG AS STATED IN 'O AUBREY ROAD. LEFT INTO GILLITS ROAD AND ANFIELD ROAD AND RIGHT AGAIN INTO RICHMO	THEN LEFT INTO W	ONG RICHMOND ROAD M1 TURN LEFT INTO SWANFIELD ROAD, ESTMEAD TAXI STOP AND RETURN ALONG GILLITS ROAD, TURN /E BACKWARDS TO THE STARTING POINT USING THE FORWARD
12.5	2206R12206RK0	0049302 - TSHELIMNYAMA TO PINETOWN		
	AND THEN TURI DRIVE ALONG T TURN RIGHT IN AND PROCEED RETURN ROUTE	N LEFT INTO ALEXANDER ROAD AND LEFT INTO . HE RESIDENTIAL AREA AT EMMAUS TO A DESIG TO WESTMEAD ROAD, THEN LEFT INTO RICHMOI TO ANDERSON TAXI RANK IN PINETOWN E BACK TO THE STARTING POINT AT TSHELIMNY.	ALBERT ROAD. RIGH NATED PICK-UP POI ND ROAD BECOMING AMA: FROM ANDERS	ICIS ROAD, THEN LEFT INTO RICHMOND ROAD (M1). DRIVE ALONG HT TURN INTO WESTMEAD ROAD AND LEFT INTO EMMAUS ROAD. INT/ DROP-OFF POINT AND PROCEED ALONG EMMAUS ROAD, G OLD MAIN ROAD (M31). TURN RIGHT INTO ANDERSON STREET SON TAXI RANK TURN LEFT INTO ANDERSON STREET AND LEFT ALL DROP-OFF POINTS USING THE FORWARD ROUTE IN REVERSE.
12.6	PASSENGERS,	LEFT TO UMHLATHUZANA ROAD, LEFT TO ABOTT	T FRANCIS, PICK UP	X UP PASSENGERS, RIGHT TO NKAZIMULO ROAD, PICK UP PASSENGERS, LEFT TO M13, TURN LEFT TO PIONEER ROAD, SET O OLD MAIN ROAD (R103), TURN RIGHT TO HILLCREST TAXI RANK.
12.7	PASSENGERS, I N3, OFF RAMP 1	LEFT TO UMHLATHUZANA ROAD, LEFT TO ABOTT	T FRANSIS, PICK UP 2 (SHEPSTONE ROAI	CK UP PASSENGERS, RIGHT TO NKAZIMULO ROAD, PICK UP PASSENGERS, LEFT TO M1 (RICHMOND ROAD), TURN RIGHT TO D) BECOMES, QASHANA KHUZWAYO, RIGHT TO ESCOM ROAD, ON THE SAME ROUTE TO TSHELIMNYAMA.
12.8	PASSENGERS, I RIGHT TO R.K. I ALTERNATIVE FROM TSHELIM UMHLATHUZAN ROAD, SET DOV LEFT TO KLAAR	LEFT TO UMHLATHUZANA ROAD, LEFT TO ABOTT (HAN CIRCLE INTO R.K. KHAN HOSPITAL AND RE NYAMA TAXI RANK TO UHLATHUZANA ROAD, PIC A ROAD, LEFT TO ABOTT FRANSIS, PICK UP PAS VN PASSENGERS, LEFT TO WINGEN ROAD, RETI	T FRANSIS, PICK UP TURN ON THE SAME CK UP PASSENGERS SENGERS, RIGHT TO JRN ON WINGEN RO ET, INTO CROSSMOO	I, RIGHT TO NKAZIMULO ROAD, PICK UP PASSENGERS, LEFT TO O M1, LEFT TO HANS DETTMAN (M34), RIGHT TO KLAARWATER AD AT GLEN RIDGE PRIMARY SCHOOL, SET DOWN PASSENGERS, OR STREET, LEFT TO MOORCROSS STREET, JOIN R.K. KHAN

		transport Department:		GAZETTE LGKZNG18-2020-DEC
4	ALL ALL ALL	Transport Province of KwaZulu-Natal		REGION: ALL
1)	Application Nur	nber: APP0126288	2)	Gazette Number: LGKZNG18-2020-DEC
3)	Applicant: NR S ID NO. 67102209 Association: M		4)	Applicant Address: P.O BOX 10 MTWALUME
5)	Existing Licenc ID NO. 6004045	e Holder: MS SHAZI 371081	6)	4220 Existing Licence Holder Address: P O BOX 46099 HIBBERDENE KWAZULU-NATAL KWA-ZULU NATAL 4220
7)	Type of application	tion: DECEASED TRANSFER AND NEW OPERATING	8)	Operating Licence Number: LKNKZN0112939
9) 11)	Vehicle Type: N Region: UGU-O		10)	1 X 9-16 (SEATED) + 0 (STANDING)
12.1	2206LS22067A1	0047684 - MTWALUME TO PORT SHEPSTONE		
	DROP AND PICK	(UP THEN TURN LEFT INTO PORT SHEPSTONE OLD MAIN R LEFT TURN INTO REYNOLD STREET ALONG LEFT TURN INT	DAD AL	HIBBERDENE TURN LEFT INTO HIBBERDENE SPAR TAXI RANK DNG RIGHT TURN INTO BAISLY STREET RIGHT TURN INTO CONNOR ON MANDELA AVENUE ALONG RIGHT TURN INTO PORT
	-OR-			
		IN ROAD, RIGHT TURN INTO ANGLICAN CHURCH ROAD ALOI DNE TAXI RANK OR ALONG MARBURGH ROAD INTO FACTORI		TURN INTO NELSON MANDELA AVENUE ALONG RIGHT TURN INTO P AND PICK BACK INTO PORT SHEPSTONETAXI RANK.
12.2	2206LS22066V1	0047685 - MTWALUME TO UMZINTO		
	IFAFA BEACH N		T TURN	E STATION NO.79,LEFT TURN INTO N2 FREEWAY LEFT TURN INTO INTO PARK RYNIE UMZINTO 104 ALONG WEST OF PARK RYNIE TO IK.
	-OR-			
	RIGHT INTO UM SCOTTBURGH H	ME TAXI RANK LEFT TURN INTO UMZINTO OLD MAIN ROAD A ZINTO MAIN ROAD ALONG RIGHT TURN INTO UMZINTO TAXI HOSPITAL RIGHT TURN INTO SCOTTBURGH HOSPITAL RIGH" IROP OFF RENISHAW STATION BACK TO UMZINTO TAXI RAN	RANK (TURN	
	RETURN JOURNEY ALONG MAIN ROAD UMZINTO LEFT TURN INTO PARK RYNIE ROAD RIGHT TURN INTO N2 FREEWAY ALONG LEFT TURN INTO IFAFA BEACH 84 DROF BACK INTO N2 FREEWAY LEFT TURN INTO UMZUMBE RIGHT TURN ALONG MTWALUME 79 LEFT TURN INTO PORT SHEPSTONE OLD MAIN ROAD ALONG RIGHT TURN INTO MTWALUME TAXI RANK.			
	-OR-			
	RETURN FROM RANK.	UMZINTO TAXI RANK ALONG MAIN ROAD RIGHT TURN INTO	HIBBER	DENE OLD MAIN ROAD ALONG RIGHT TURNS MTWALUME TAXI
12.3	22064C22063V0	0047687 - MTWALUME TO HIBBERDENE		
		UME TAXI RANK TO HIBBERDENE LEFT TURN INTO UMZINTO /AY ALONG LEFT TURN INTO HIBBERDENE SPAR TAXI RANK		AIN ROAD, RIGHT TURN INTO MTWALUME STATION 79 RIGHT TURN
12.4	22064C22063U0	0047688 - 1.7 FROM MTWALUME TAXI RANK TO UMZUMBE		
	STORE PICK AN			T TURN MSWILILI D946, ALONG RETURN FROM KWAHLONGWA INTO ETSHENI D950 PICK AND DROP ALONG KWAHLONGWA
	ALONG KWAHLO	ONGWA TRIBAL AUTHORITY ROAD RIGHT TURN INTO PORT S O CONNOR STREET ALONG RIGHT TURN TO REYNOLD STRE		ONE OLD MAIN ROAD RIGHT TURN INTO BAISLY STREET ALONG NG LEFT TURN TO PORT SHEPSTONE TAXI RANK.
	RETURN JOURN	IEY ROUTES AS ABOVE. ALL LOCAL ROUTES DROP AND PICK U	PS.	
12.5	22064C21004R1	0049099 - MTWALUME TO DURBAN METRO		
	MOORE ROAD (NG THE N2, INTO M4 (ALBERT LUTHULI FREEWAY), LEFT INTO ND PROCEED TO AN APPROVED TAXI RANK AT THE CORNER OF
	STREET, RIGHT			NGATE ROAD, LEFT INTO WARWICK AVENUE, RIGHT INTO ALICE UTHULI FREEWAY) ALONG THE M4, INTO THE M2 AND PROCEED



transport Department:

GAZETTE LGKZNG18-2020-DEC

Transport Province of KwaZulu-Natal

REGION: ALL

12.6 22064C2100HE00049100 - MTWALUME TO PORT SHEPSTONE

FROM MTWALUME TAXI RANK, ALONG ISIPOFU ROAD TO OLD MAIN ROAD (PORT SHEPSTONE AND HIBBERDENE) LEFT INTO HIBBERDENE SPAR TAXI RANK (DROP AND PICK UP) LEFT INTO PORT SHEPSTONE OLD MAIN ROAD, TURN RIGHT INTO BAISLY STREET, RIGHT INTO CONNOR STREET, LEFT INTO REVNOLD STREET, LEFT INTO NELSON MANDELA AVENUE, RIGHT INTO PORT SHEPSTONE TAXI RANK.

ALONG MAIN ROAD, RIGHT INTO ANGLICAN CHURCH ROAD, LEFT INTO NELSON MANDELA AVENUE, RIGHT INTO PORT SHEPSTONE TAXI RANK.

OR ALONG MARBURGH ROAD INTO INDUSTRIAL AREA, DROP AND PICK AND RETURN INTO PORT SHEPSTONE TAXI RANK ALONG THE SAME ROUTE.

RETURN JOURNEY ALONG NELSON MANDELA AVENUE RIGHT INTO REYNOLD STREET, LEFT INTO ACKEN STREET LEFT INTO DURBAN OLD MAIN ROAD TO HIBBERDENE AND INTO ISIPOFU OLD MAIN ROAD TO UMZUMBE MAGESTERIAL DISTRICT COURT AT TURTON INTO MTWALUME TAXI RANK. OR

LEFT INTO ISIPOFU ROAD TO MABHELENI SHAYA MOYA TAXI RANK, DROP AND PICK UP, AND RETURN TO MTWALUME TAXI RANK.

	I I I I I I I I I I I I I I I I I I I	transport Department: Fransport Province of KwaZulu-Natal		GAZETTE LGKZNG18-2020-DEC REGION: ALL
1)	Application Numb	er: APP0126291	2)	Gazette Number: LGKZNG18-2020-DEC
3)	Applicant: JR SHA ID NO. 550314578 Association: ST V		4)	Applicant Address: J 31910 KRANSSKLOOF HOSTEL CLERMONT PINETOWN 3610
5)	Existing Licence I ID NO. NOT APPL	Holder: NOT APPLICABLE CABLE	6)	Existing Licence Holder Address: NOT APPLICABLE
7)		n: NEW OPERATING LICENCE	8)	Operating Licence Number: NOTAVAILABLE
9)	Vehicle Type: MIN		10)	1 X 15 (SEATED) + 0 (STANDING)
11)	Region: DURBAN			
12.1	2206R621004R000	48150 - ST WENDOLINS TO DURBAN		
				OND ROAD) TURN RIGHT INTO N3 TURN LEFT INTO OLD DUCHT SLISH MARKET, RIGHT INTO WARWICK AVENUE RANK NO.107 AND
	TURN LEFT INTO C STREET, TURN LE	OLD DUTCH ROAD, JOINING ALICE STREET TURN RIGHT	INTO SOL	R, TURN LEFT INTO M1 (RICHMOND ROAD) TURN RIGHT INTO N3 LDIERS WAY, RIGHT INTO PINE STREET, TURN RIGHT INTO RUSSEL E ROAD TO ENGLISH MARKET, RIGHT INTO WARWICK AVENUE
	RIGHT INTO N3, TU		D, RIGHT	TO LUGANDA, TURN LEFT INTO INTAKE ROAD, TURN LEFT M1 TURN SERVICE ROAD BEHIND ENGLISH MARKET, TURN LEFT INTO T WENDOLINS TAXI RANK.
	SAVANNA DRIVE, TURN RIGHT INTO	TURN RIGHT INTO M1, TURN LEFT INTO HANS DETTMAN STAPLETON ROAD, TURN RIGHT M13, TURN LEFT INTO EHIND ENGLISH MARKET, RIGHT INTO WARWICK AVENU	I HIGHWA' N3, TURN	TO LUGANDA TURN RIGHT INTO THORNTREE AVENUE JOINING Y (M34) INTO LIMPUS ROAD, LEFT INTO (M5) UNDERWOOD ROAD, N LEFT INTO OLD DUTCH ROAD, RIGHT MARKET ROAD, RIGHT ANK NO.107 AND BACK TO WELBEDATCH WEST AND ST
12.2	2206R621004R000	48151 - ST WENDOLINS - DURBAN VIA JACOBS		
	TURN RIGHT INTO QUALITY STREET,	M1 (HIGGINSON HIGHWAY), TURN LEFT INTO SOUTH CO	DAST ROA TURN RIG	IRN RIGHT INTO THORNTREE AVENUE JOINING SAVANNA DRIVE, AD (R102) TURN LEFT INTO BARRIER LANE, TURN LEFT INTO GHT INTO M4 PROCEED TO DURBAN, TURN LEFT INTO SMITH UE AND RETURN TO ST WENDOLINS TAXI RANK.
12.3	2206R62206RK000	51171 - ST WENDOLINS TO PINETOWN		
	HOSPITAL ROAD, LEFT INTO M1 (RIC RIGHT INTO ALEX	LEFT INTO MARIANHILL HOSPITAL TAXI RANK AND BACK CHMOND ROAD) TURN LEFT INTO WESTMEAD ROAD, TU	(INTO HO RN RIGHT	ROAD) TURN LEFT INTO ABBOT FRANCIS ROAD, TURN RIGHT INTO SPITAL ROAD, TURN LEFT INTO ABBOT FRANCIS ROAD, TURN T INTO CIRCUIT ROAD, TURN RIGHT INTO CLARK ROAD, TURN G OLD MAIN ROAD, TURN RIGHT INTO ANDERSON ROAD STRAIGHT
	ROAD), TURN LEF HOSPITAL ROAD, INTO CIRCUIT ROA	T INTO ABBOT FRANCIS ROAD, TURN RIGHT INTO HOSP TURN LEFT INTO ABBOT FRANCIS ROAD, TURN LEFT INT AD, TURN RIGHT INTO CLARK ROAD, TURN RIGHT INTO A RIGHT INTO ANDERSON ROAD STRAIGHT INTO ANDER	ITAL RÓA FO M1 (RIC ALEXANDI	URN RIGHT INTO INTAKE ROAD, TURN LEFT INTO M1 (RICHMOND D, LEFT INTO MARIANHILL HOSPITAL TAXI RANK AND BACK INTO CHMOND ROAD, TURN LEFT INTO WESTMEAD ROAD, TURN RIGHT ER ROAD, TURN LEFT INTO M1 (RICHMOND ROAD) BECOMING OLD I RANK AND BACK TO KLAARWATER TAXI RANK AND ST
	INTO M1 (RICHMO RANK AND BACK I WESTMEAD ROAD (RICHMOND ROAD	ND ROAD), TURN LEFT INTO ABBOT FRANCIS ROAD, TUI NTO HOSPITAL ROAD, TURN LEFT INTO ABBOT FRANCIS 1, TURN RIGHT INTO CIRCUIT ROAD, TURN RIGHT INTO C	RN RIGHT S ROAD, T CLARK RO RSON RO	ROAD TO LUGANDA, TURN LEFT INTO INTAKE ROAD, TURN LEFT FINTO HOSPITAL ROAD, LEFT INTO MARIANHILL HOSPITAL TAXI TURN LEFT INTO M1 (RICHMOND ROAD) TURN LEFT INTO DAD, TURN RIGHT INTO ALEXANDER ROAD, TURN LEFT INTO M1 IAD STRAIGHT INTO ANDERSON TAXI RANK AND BACK INTO
	TURN LEFT INTO N HOSPITAL TAXI RA INTO WESTMEAD	/1 (RICHMOND ROAD) TURN LEFT INTO ABBOT FRANCIS NNK AND BACK INTO HOSPITAL ROAD, TURN LEFT INTO	S ROAD, T ABBOT FF	IRN RIGHT TO THORNTREE AVENUE JOINING SAVANNA DRIVE, TURN RIGHT INTO HOSPITAL ROAD, LEFT INTO MARIANHILL RANCIS ROAD, TURN LEFT INTO M1 (RICHMOND ROAD) TURN LEFT RK ROAD, TURN RIGHT INTO ALEXANDER ROAD, TURN LEFT INTO
12.4	2206R62209WC000	048152 - ST WENDOLINS TO ISIPINGO		
	TURN RIGHT INTO OLD MAIN ROAD (I	M1 (HIGGINSON HIGHWAY), TURN LEFT INTO SOUTH CO M35), RIGHT ALEXANDER AVENUE INTO TAXI RANK AND	DAST ROA	RN RIGHT INTO THORNTREE AVENUE JOINING SAVANNA DRIVE, AD (R102) TURN LEFT INTO PRINCE MCWAYIZENI DRIVE, LEFT INTO) WELBEDATCH WEST AND ST WENDOLINS TAXI RANK.
12.5	FROM ST WENDO TO KLAARWATER ONLY AND THEN T ALTERNATIVE RO	ROAD (NO PICK UP OF PASSENGERS), AND RIGHT TO S 'URN RIGHT TO RANK NO 109 OPPOSITE RK KHAN HOSF JTE	HALLCRO PITAL AND	TO HANS DETMAN HIGHWAY (M34), PICK UP PASSENGERS, RIGHT DSS ROAD, LEFT TO RK KHAN CIRCLE, SET DOWN PASSSENGERS D RETURN ON THE SAME ROUTE TO ST WENDOLINS TAXI RANK
	FROM ST WENDO			KHAN CIRCLE, ONLY SETTING DOWN OF PASSENGERS, RIGHT TO WENDOLINS TAXI RANK.

	transport Department: Transport Province of KwaZulu-Natal		GAZETTE LGKZNG18-2020-DEC REGION: ALL
1)	Application Number: APP0126312	2)	Gazette Number: LGKZNG18-2020-DEC
3)	Applicant: B.E PHEWA ID NO. 5704015446083 Association: MSHIYENI AND B-RANK	4)	Applicant Address: LOT 1029 ILLOVO TOWNSHIP UMZUNGULU ROAD AMANZIMTOTI 4126
5)	Existing Licence Holder: NOT APPLICABLE ID NO. NOT APPLICABLE	6)	Existing Licence Holder Address: NOT APPLICABLE
7)	Type of application: NEW OPERATING LICENCE	8)	Operating Licence Number: NOTAVAILABLE
9)	Vehicle Type: MINIBUS	10)	1 X 13 (SEATED) + 0 (STANDING)
11)	Region: NINGIZMU 1		
12.1	2209WC2206LS00053711 - ISIPINGO B RANK TO PRINCE MSHIYENI HOS 1. ISIPINGO FROM B RANK OPPOSITE PICK & WIN SUPERMARKET TO JOIN ALEXAN THOMAS AVENUE, 1ST TURN RIGHT WHICH IS THOMAS AVENUE, 1ST T JUNCTION, AND TURN RIGHT INTO PRINCE MCWAYIZENI DRIVE AND MSHIYENI HOSPITAL AND TURN LEFT INTO ACCESS ROAD TO PRINCE GATE, AND LOAD AND RETURN TO ISIPINGO ALONG THE FORWARD R REUNION TAXI RANK.	NDER AVENUE TURN RIGHT LEFT INTO M MSHIYENI HO	WHICH IS CHURCH LANE, LEFT INTO ISIPINGO OLD MAIN ROAD TO ANGOSUTHU HIGHWAY. START TO DROP OFFF AND ALL STOPS TO SPITAL, AND DROP OFF AT HOSPITAL AT RANK OUTSIDE OF THE

		transport Department: Transport Province of KwaZulu-Natal		GAZETTE LGKZNG18-2020-DEC REGION: ALL
1)	Application Nur	nber: APP0126317	2)	Gazette Number: LGKZNG18-2020-DEC
3)	Applicant: SP D ID NO. 90022054 Association: IN		4)	Applicant Address: 123 LINNET ROAD WOODHAVEN 4004
5)	Existing Licence ID NO. NOT APP	e Holder: NOT APPLICABLE PLICABLE	6)	Existing Licence Holder Address: NOT APPLICABLE
7)	Type of applicat	tion: NEW OPERATING LICENCE	8)	Operating Licence Number: NOTAVAILABLE
9)	Vehicle Type: M	INIBUS	10)	1 X 14 (SEATED) + 0 (STANDING)
11)	Region: GREAT	ERNORTH		
12.1	FROM EMTSHEE			T TO RAILWAY ROAD,LEFT TO RAILWAY ROAD TO BRIDGE CITY / ROAD TAKE LEFT TO M25 BACK TO EMTSHEBHENI TAXI RANK.
12.2	EMTSHEBHENI RIGHT MALAND LEFT R102, TUR AROUND AT THI RANK AND RET ROAD, RIGHT IN	ELA ROAD, INTO HANSLET ROAD, RIGHT ABERD N RIGHT PHOENIX HIGHWAY, LEFT R102, RIGHT E RANK AND PROCEED ON IRELAND STREET, RI JRN BACK ON THE SAME ROUTE TO VERULAM 1	FO TONGAAT TAXI F ARE DRIVE, RIGHT 'INANDA ROAD, LEF GHT INANDA, RIGH' FAXI RANK PROCEE GHT PHOENIX HIGHV	AANK PROCEED ALONG NTOKOZO ROAD, RIGHT MUSA ROAD, PHOENIX HIGHWAY, PASS MAHATMA GHANDI MEMORIAL HOSPITAL TIRELAND STREET, DROP OFF AT VERULAM TAXI RANK, TURN TR102, LEFT INTO MARKET LANE AND PROCEED TO TONGAAT TAXI D ALONG NTOKOZO ROAD, RIGHT MUSA ROAD, RIGHT MALANDELA WAY, LEFT INTO R102, RIGHT INANDA ROAD, LEFT TURN IRELAND
12.3	FROM EMTSHEE ROUTE. FROM E		EFT DALMEY MAIN	DUSE ROAD UNTIL EMEPHINI DAM AND RETURN BACK ON THE SAME E INTERSECTION P138 AND MOLWENI ROAD AT GWALA'S HOUSE
12.4		0054647 - EMTSHEBHENI TO KWA-MASHU CROS 3ENI TAXI, RIGHT ALONG M25, RIGHT MALANDE		CROSSBOADS TAXI BANK
12.5	2206OA2206S90 FROM: EMTSHE	0054662 - EMTSHEBHENI TO KWA-MASHU MENS	HOSTEL RIGHT TO MALAND	ELA ROAD, LEFT INTO MUSA ROAD, LEFT INTO JABULA ROAD AND
12.6	220BGR220BGR	00194094 - EMTSHEBHENI PICK UP POINTS.		
	PICK UP POINT	ONE.		
		3HENI TAXI RANK ON M25 PROCEED TO P138 LE IAD, JOIN P138, TURN RIGHT TO M25 AND BACK		ZULU ROAD, PROCEED TO NAMIBIA FROM NAMIBIA BACK TO I RANK.
	PICK UP POINT	TWO.		
		3HENI TAXI RANK ON M25,STRAIGHT TO P138, LE ROAD TURN RIGHT TO P138 JOIN M25 BACK TO		IAIN ROAD UNTIL EMEPHINI DAM, FROM EMEPHINI DAM BACK TO (I RANK.
	PICK UP POINT	THREE.		
	TO P138 JOIN M	25 BACK TO EMTSHEBHENI TAXI RANK.	URNING AT THE INT	ERSECTION P138 AND MOLWENI ROAD AT GWALA'S HOUSE BACK
12.7	220BGR220BGR	00194096 - EMTSHEBHENI TO EMTSHEBHENI		
		3HENI TAXI RANK ON M25, STRAIGHT TO P138, T RIGHT M27, LEFT M25 AND RIGHT INTO EMTSHE		NAMED ROAD, PASS OLD POST OFFICE UNTIL GOGO VUMA STORE,
	PICK UP POINT	TWO.		
	FROM EMTSHEE M25 BACK TO E		ROAD TO CONGO A	ND RETURN BACK UNNAMED ROAD TURN RIGHT TO M27 RIGHT TO
	PICK UP POINT	THREE.		
		BHENI TAXI RANK ON M25, RIGHT TO M27, LEFT (DIN M25 BACK TO EMTSHEBHENI TAXI RANK.	ON UNNAMED ROAL	D UNTIL NYONITHWELENYE AND RETURN TO UNNAMED ROAD
	PICK UP POINT	FOUR.		
				E EXTENSION, PASS MBONAMBI GENERAL DEALER UNTIL SS ER, LEFT TO M27 JOIN M25 BACK TO EMTSHEBHENI TAXI RANK.
	PICK UP POINT	FIVE.		
	FROM EMTSHEE		DCEED TO ETAFULE	NI/ EKUKHANYENI AND RETURN BACK TO M27 JOIN M25 BACK TO
	PICK UP POINT	SIX.		
		3HENI TAXI RANK ON M25,RIGHT INTO M27, TURI AZI JOIN UNNAMED ROAD LEFT TO M27 JOIN M2		NAMED ROAD BETWEEN SS STORE & NGOQOKAZI,RETURN BACK IENI RANK.

		transport Department: Transport Province of KwaZulu-Natal	GAZETTE LGKZNG18-2020-DEC REGION: ALL
12.8	KZPRERC27160	82 - EMTSHEBHENI TO KWAMASHU TAXI RA	NK
	TO 108466 PICK PASSENGERS, I SET DOWN PAS	UP PASSENGERS, THEN LEFT TO CURNICH LEFT TO XOLANI MNGADI AVENUE PICK UP	OVU HIGHWAY) PICK UPMPASSENGERS, LEFT TO 108818 PICK UP PASSSENGERS, RIGHT K NDLOVU HIGHWAY PICK UP PASSENGERS, LEFT TO NTOMBI BIKO STREET PICK UP PASSENGERS, LEFT TO NTOMBI STREET, LEFT TO M25, LEFT TO INDUSTRIAL PARK ROAD T DOWN PASSENGERS, INTO HUNSLET DRIVE, JOIN MALANDELA ROAD, RIGHT TO HE SAME ROUTE.
12.9	KZPRERC27161	31 - EMTSHEBHENI TO KWA MASHU HOSTE	L
	108466 PICK UP LEFT TO XOLAN MALANDELA RC	PASSENGERS, LEFT TO CURNICK NDLOVU	OVU HIGHWAY) PICK UP PASSENGERS, LEFT TO 108818 PICK UP PASSENGERS, RIGHT TO J HIGHWAY PICK UP PASSENGERS, LEFT TO NTOMBI BIKO STREET PICK UP PASSENGERS, LEFT TO NTOMBI STREET, LEFT TO M25 PICK UP AND SET DOWN PASSENGERS, LEFT TO ROAD SET DOWN PASSENGERS, LEFT TO JABULA ROAD, JOIN NTOKOZO ROAD INTO
12.10	KZPRERC27161	80 - EMTSHEBHENI TO MOUNT EDGECOMB	E
	108466 PICK UP LEFT TO XOLAN SIPHOSETHU R	PASSENGERS, LEFT TO CURNICK NDLOVU II MNGADI AVENUE PICK UP PASSENGERS, OAD SET DOWN PASSENGERS, LEFT TO HII	OVU HIGHWAY) PICK UP PASSENGERS LEFT TO 108818 PICK UP PASSENGERS, RIGHT TO J HIGHWAY PICK UP PASSENGERS, LEFT TO NTOMBI BIKO STREET PICK UP PASSENGERS, LEFT TO NTOMBI STREET, LEFT TO M25, TO R102, PASS WHITEHOUSE, RIGHT TO LLHEAD DRIVE SET DOWN PASSENGERS TO GOLF COURSE DRIVE, LEFT TO SIPHOSETHU 3 ON STREET TAXI RANK AND RETURN ON THE SAME ROUTE.
12.11	KZPRERC27162	29 - EMTSHEBHENI TO PHOENIX PLAZA	
	108466 PICK UP LEFT TO XOLAN RIGHT TO FERN	PASSENGERS, LEFT TO CURNICK NDLOVU II MNGADI AVENUE PICK UP PASSENGERS, I DRIVE, RIGHT TO FARNHAM DRIVE SET DO	OVU HIGHWAY) PICK UP PASSENGERS, LEFT TO 108818 PICK UP PASSENGERS, RIGHT TO J HIGHWAY PICK UP PASSENGERS, LEFT TO NTOMBI BIKO STREET PICK UP PASSENGERS, RIGHT TO JUBA BLOSE STREET PICK UP PASSENGERS, RIGHT TO PAT MARSHALL STREET, JWN PASSENGERS, LEFT TO LENHAM DRIVE, LEFT TO PHOENIX HIGHWAY, RIGHT TO IK 470 – 479 AND RETURN ON THE SAME ROUTE.

		transport Department: Transport Province of KwaZulu-Natal		GAZETTE LGKZNG18-2020-DEC REGION: ALL
1)	Application Nun	nber: APP0126320	2)	Gazette Number: LGKZNG18-2020-DEC
3)	Applicant: MD D ID NO. 61112655 Association: FC		4)	Applicant Address: BOX 64277 CHOBENI CENTRE ISIPINGO 4110
5)	Existing Licence ID NO. NOT APF	e Holder: NOT APPLICABLE PLICABLE	6)	Existing Licence Holder Address: NOT APPLICABLE
7)	Type of applicat	tion: NEW OPERATING LICENCE	8)	Operating Licence Number: NOTAVAILABLE
9)	Vehicle Type: M	INIBUS	10)	1 X 13 (SEATED) + 0 (STANDING)
11)	Region: NINGIZ	MU 1		
12.1	 2206PT21004R00051023 - FOLWENI TO DURBAN STARTING POINT ON D994, PASSING DEPARTMENT OF AGRICULTURE, NJAPHA STORE, ZAMAKAHLE STORE, CHARLES SABLEO HIGH SCHOOL, NATHANIEN HP SCHOOL, TURN RIGHT R603, LEFT M35, LEFT OLD MAIN ROAD, INTO JEFFELS ROAD, INTO WILCOX ROAD, PASS TRADE CENTRE, RIGHT R102/PROSPECTO ROAD, LEFT N2, LEFT INTO M4, LEFT MOORE ROAD, RIGHT WARWICK AVENUE, INTO UNIVERSITY AVENUE AND PROCEED TO THE UNIVERSITY CAR PARK RANK. RETURN TRIP. FROM UNIVERSITY AVENUE, TURN RIGHT LANCERS ROAD, LEFT WILLS ROAD, LEFT SYRINGA ROAD, LEFT BEREA ROAD, INTO WEST STREET, RIGHT PARK STREET, INTO M4 / INKOSI ALBERT LUTHULI HIGHWAY, LEFT N2, PASS DURBAN INTERNATIONAL AIRPORT, TURN RIGHT PROSPECTON ROAD, LEFT WILCOX ROAD, INTO JEFFELS ROAD, RIGHT M35, PASSING MALUKAZI TOWNSHIP, AFTER MBHOKODWENI BRIDGE, PICK AND DROP OFF PASSENGERS, LEFT NDABEZITHA ROAD AND RANK AT FOLWENI TAXI RANK. 			
12.2	2.2 2206PT2202JB00051019 - 2. FOLWENI TO JACOBS. FROM FOLWENI TAXI RANK ON NDABEZITHA ROAD, PROCEED ALONG NDABEZITHA ROAD, TURN RIGHT M35, TURN LEFT TO OLD MAIN ROAD, INTO JEFFELS ROAD, INTO WILCOX ROAD, PASS TRADE CENTRE, TURN RIGHT TO PROSPECTON ROAD, TURN LEFT INTO N2, PASS DURBAN INTERNATIONAL AIRPORT, LEFT INTO INKOSI ALBERT LUTHULI HIGHWAY, TURN OFF MEREWENT, RIGHT DURANTA ROAD, TURN LEFT LANSDOWNE ROAD, RIGHT LEFT INTO INKOSI ALBERT LUTHULI HIGHWAY, TURN OFF MEREWENT, RIGHT DURANTA ROAD, TURN LEFT LANSDOWNE INTO TEAKWOOD ROAD, INTO JACOBS ROAD, TURN AROUND AT THE M4 INTERCHANGE, BACK ALONG BALFOUR ROAD, RIGHT INTO QUALITY STREET, LEFT M4 / INKOSI ALBERT LUTHULI HIGHWAY, LEFT ROSPECTON ROAD, LEFT OLD MAIN ROAD, RIGHT TO JADWAT STREET, INTI SIPINGO TAXI RANK.			
12.3	FROM AN APPR		MPANY	D, TURN RIGHT M35, PROCEED ALONG M35, LEFT INTO OLD MAIN , TURN LEFT TO THE AVENUE EAST, TURN RIGHT PROSPECTON ISIPINGO.
12.4	FROM ISIPINGO PASSING MBHO POLICE STATIO	00051018 - FOLWENI TO ISIPINGO RANK ON JADWAT STREET, RIGHT OLD MAIN ROAD, TURN KODWENI BRIDGE, DROPPING AND PICKING OF PASSENGE N, NKONKA RESERVE, DODOZA RESERVE, FOLWENI GARAG RANK AND RETURN BACK ON THE SAME ROUTE.	rs goin	O M35, PROCEED TOWARDS MALUKAZI TOWNSHIP. AFTER IG TO FOLWENI, PASSING EMATSHENI AMHLOPHE, NSIMBINI, VENI POLICE STATION, TURN LEFT NDABEZITHA ROAD, INTO
12.5	FROM FOLWENI ROAD, TURN RIG AMANZIMTOTI, N	GHT INTO KINGSWAY, OVER MBHOKODWENI BRIDGE, PASS	ATHLO	LEFT OLD MAIN ROAD, TURN RIGHT JEFFELS ROAD, INTO JOYNER NE PARK, KINGSWAY HOSPITAL, PROCEED ALONG R102, PASS I TESTING CENTRE, ALONG R102, BECOMING KINGSWAY, INTO
12.6	FROM ISIPINGO M35, PASSING A		NI POLI	RN RIGHT M35, PASSING MALUKAZI TOWNSHIP, PROCEED ALONG 2E STATION, TURN LEFT GOLOKODO HIGHWAY, PASS GOLOKODO JRCH, RETURN TO ISIPINGO RANK ON THE SAME ROUTE.

		transport Department: Transport Province of KwaZulu-Natal		GAZETTE LGKZNG18-2020-DEC REGION: ALL	
1)	Application Nu	mber: APP0126324	2)	Gazette Number: LGKZNG18-2020-DEC	
3)	Applicant: NV N ID NO. 6701090	/AGCABA	4)	Applicant Address: Z 1400 UKUKHANYA AVENUE PO BOX UMLAZI 4031	
5)	Existing Licenc ID NO. NOT API	e Holder: NOT APPLICABLE PLICABLE	6)	Existing Licence Holder Address: NOT APPLICABLE	
7)	Type of applica	tion: NEW OPERATING LICENCE	8)	Operating Licence Number: NOTAVAILABLE	
9)	Vehicle Type: M		10)	1 X 12 (SEATED) + 0 (STANDING)	
11)	Region: NINGIZ	MU 2	-		
12.1	2202IR2202IR00	049177 - CONDITIONS - BHEKITHEMBA TAXI ASS	SOCIATION		
	1.PASSENGERS	S MAY BE PICKED UP AND / OR SET DOWN ONLY	AT DESIGNATED TA	XI RANKS OR TAXI STOPS, WHICH WILL EXCLUDE BUS STOPS.	
		ANKING ON PRIVATE PROPERTY IS NOT PERMIT LIED TO THE BOARD	TED WITHOUT THE	NRITTEN PERMISSION OF THE LANDLORD, A COPY OF WHICH	
	ACT 22 OF 2000	VING ENTERED INTO AN AGREEMENT WITH OTH I, THE PICKING UP AND SETTING DOWN DOWN O UST BE SUPPLIED TO THE BOARD	HER OPERATORS ON OF PASSENGERS ON	A COMMON ROUTE, AS CONTEMPLATED IN SECTION 88(2)(B) OF SUCH ROUTE IS NOT PERMITTED, A COPY OF SUCH AN	
	 4. AT RANKS, WHETHER ON STREET OR OFF-STREET, ONLY THE TAXIS THAT CAN BE ACCOMMODATED IN THE DEMARCATED AREA MAY OCCUPY THE RANK, EXCESS VEHICLES MUST HOLD ELSEWHERE AT DESIGNATED HOLDING AREAS 5. RANK PERMITS OR LETTERS OF AUTHORITY MUST BE PRODUCED IN RESPECT OF ALL RANKS IN MUNICIPALITY ARREARS, IN PARTICULAR MAJOR TOWN AND CITIES. 6. THE ALLOCATION OF ANY ROUTE OR PORTION OF A ROUTE IS SUBJECT TO THE CONDITION THAT IT HAS BEEN APPROVED AND ALLOCATED IN GOOD FAITH AND THAT SUCH ROUTE WILL BE INVALID SHOULD IT TRANSPIRE THAT THE ROUTE PORTION THEREOF WILL, OR HAS CAUSED CONFLICT DUE TO IT HAVING BEEN APPROVED BASED ON INCORRECT OR FALSE INFORMATION SUPPLIED TO THE BOARD OR AS RESULT OF AN ERROR. IN SUCH INSTANCE THE OPRETAINING LICENSE MUST BE RETURNED TO THE BOARD FOR CORRECTION. 7. THE VEHICLE MUST BE COVERED BY MOTOR VEHICLE INSURANCE AS WELL AS PERSONAL LIABILITY INSURANCE. 				
12.2	FROM CC SEC	00049169 - SECTION CC TO ISIPINGO / PROSPEC TION TAXI RANK INTO SOUTH SPINAL ROAD, LEF IBULU ROAD (M 35) AND PROCEED TO ISIPINGO	T INTO 2104, LEFT II	NTO 2103 AND PROCEED TO M.R. 60 AND TURN LEFT INTO AND S PER ROUTES 6.1 OR 6.2 AND RETURN ALONG THE SAME ROUTE	
12.3	FROM AA SECT LEFT INTO BOY		INTO BHUBESI LANE	E, RIGHT INTO DINGANE AVENUE, RIGHT INTO NGWENYA GROOVE, O SIMELANE DRIVE. ENTER SOUTH SPINAL ROAD, LEFT INTO 2104, O AS PER ROUTE NO 1.	
12.4	TO PROSPECTO PROSPECTON I		ROAD, RIGHT INTO J TURN RIGHT INTO P	EFFELS ROAD, INTO JOINER ROAD AND PROCEED INTO ROSPECTON ROAD AND PROCEED, LEFT INTO WILCOX ROAD, XZI AS PER THE FORWARD ROUTE IN REVERSE.	
12.5	2206QB2209WC	00049174 - UMLAZI SECTIONZ TO DURBAN.			
	FROM ABOVE SECTIONS AND GOES TO M35 WITH THE FOLLOWING ROUTES 2103 AND M.R 60 TURN LEFT PF OLD MAIN ROAD ENTERED TO JEFFELS ROAD CONTINUE TO WILCOX ROAD TURN RIGHT OF PROSPECTION ROAD TURN LEFT OF N2 CONTINUE TO M4 (INKOSI ALBERT LUTHULI), GOES LEFT OF MOORE ROAD TURN RIGHT OF WARWICK AVENUE GOES TO THE RANK AT CITY MARKET ENTER WITH RIGHT OF WEST STREET ALIGHT ONLY, TURN WITH LEFT OF FIELD STREET ENTER WITH RIGHT OF VICTORIA STREET ENTER TO QUEEN STREET AT THE RANK (RANK 104).				
	UMBILO ROAD / WITH THE ABOV IN M4 (INKOSI A RIGHT WITHQU	/ SARMA ROAD, ÉDWIN SWALES, RIGHT OF SOU VE ROUTE WHICH GOES TO UMLAZI. ALBERT LUTHULI) TURN RIGHT OF WEST STREE	TH COAST ROAD, LE T, TURN LEFT OF RU ET OR GOES TO QUE	IEET, LEFT OF MARKET ROAD INTO WILLIAMS/ SYDNEY ROAD, FT OF HIMALAYAS ROARD, RIGHT OF M14 INTO N2 CONTINUE SSELS STREET, TURN RIGHT TO VICTORIA STREET, AND TURN EN STREET AND TURN LEFT OF GREY STREET AND TURN RIGHT	
	AND CONTINUE		F RAMP ENTER WITH	AD STREET TURN RIGHT OF SMITH STREET CONTINUED TO M14, I RIGHT OF PROSPECTON ROAD, CONTINUE WITH LEFT OF	
	SAVILLE STREE	T TURN RIGHT OF BROAD STREET AND WE RET		ART AT DEVIS LANE TAXI RANK WE TURN LEFT AND GOES TO IENTIONED ABOVE.	
12.6	FROM M 35, LEF	00049171 - UMLAZI SECTIONAA TO ISIPINGO FT INTO OLD MAIN ROAD, LEFT INTO ALEXANDR LONG THE SAME ROUTE IN REVERSE.	A AVENUE, RIGHT IN	TO THOMAS AVENUE AND PROCEED TO ISIPINGO TAXI RANK C	

		transport Department: Transport Province of KwaZulu-Natal		GAZETTE LGKZNG18-2020-DEC REGION: ALL
12.7	238V1A2001AE0	0049175 - CONDITIONS		
	1. PASSENGERS	MAY BE PICKED UP AND/OR SET DOW	N ONLY AT DESIGNATED TAXI RANKS OR TAXI S	TOPS, WHICH WILL EXCLUDE BUS STOPS.
		NKING ON PRIVATE PROPERTY IS NOT IED TO THE BOARD.	PERMITTED WITHOUT THE WRITTEN PERMISSIO	ON OF THE LANDLORD, A COPY OF WHICH
	ACT 22 OF 2000,		VITH OTHER OPERATORS ON A COMMON ROUTE OF PASSENGERS ON SUCH ROUTE IS NOT PERM	
		HETHER ON STREET OR OFF STREET, VEHICLES MUST HOLD ELSEWHERE AT	ONLY THE TAXIS THAT CAN BE ACCOMODATED I T DESIGNATED HOLDING AREAS.	N THE DEMARCATED AREA MAY OCCUPY THE
		S OR LETTERS OF AUTHORITY MUST E IES AND IN PARTICULAR INTER-PROVI	BE PRODUCED IN RESPECT OF ALL RANKS IN MU NCIAL DESTINATIONS.	NICIPAL AREAS, IN PARTICULAR MAJOR
	GOOD FAITH AN CONFLICT DUE ERROR. IN SUCH	D THAT SUCH ROUTE WILL BE INVALIE TO IT HAVING BEEN APPROVED BASEE I INSTANCE THE OPERATING LICENCE	ROUTE IS SUBJECT TO THE CONDITION THAT IT SHOULD IT TRANSPIRE THAT THE ROUTE OR PO ON INCORRECT OR FALSE INFORMATION SUPP MUST BE RETURNED TO THE BOARD FOR CORF LE INSURANCE AS WELL AS PERSONAL LIABILITY	DRTION THEREOF WILL, OR HAS CAUSED LIED TO THE BOARD OR AS A RESULT OF AN RECTION.
12.8	238V1A238TB900	0049176 - M35 TO PROSPECTON ROAD		
		RETURN AND TURN RIGHT INTO PROSI	EFFELS ROAD, INTO JOINER ROAD AND PROCEEI PECTON ROAD AND PROCEED, INTO OLD MAIN R	

		transport		GAZETTE
2		Department:		LGKZNG18-2020-DEC
4		Transport Province of KwaZulu-Natal		REGION: ALL
	Application Nur			Constant Number LOK/NC19 2020 DEC
1)	Application Nur Applicant: ES G	nber: APP0126325	2)	Gazette Number: LGKZNG18-2020-DEC Applicant Address:
3)	ID NO. 73112654		4)	4037
5)	Existing Licence ID NO. NOT APP	e Holder: NOT APPLICABLE PLICABLE	6)	Existing Licence Holder Address: NOT APPLICABLE
7)	Type of applicat	tion: NEW OPERATING LICENCE	8)	Operating Licence Number: NOTAVAILABLE
9)	Vehicle Type: M		10)	1 X 15 (SEATED) + 0 (STANDING)
11)	Region: GREAT	ER NORTH		
12.1	FROM MTSHEB LEFT INTO INDU ROAD OFF-RAM THE N3, PROCE STREET, RIGHT 3.2 ALICE STREI STREET. CONDITIONS: ON FORWARD J IS REACHED, TH DESTINATION R	ISTRIAL PARK ROAD/BESTER'S OFF RAMP, DROPPING OFF IP TO DROP OFF PASSENGERS, PROCEED TO JOIN M25, ALC ED TO JOIN THE N3, ALONG EH N3, INTO OLD DUTCH ROAD INTO WARWICK AVENUE, LEFT INTO ETNA LANE AND PROC ET, RIGHT INTO SOLDIERS' WAY, RIGHT INTO QUEEN STREE IOURNEY, PASSENGERS TO BE PICKED UP AND DROPPED O HEREAFTER ONLY SETTING DOWN OF PASSENGERS ALONG IANK ON THE RETURN TRIP NO PASSENGERS MAY BE SET D	T INTO N PASSEN DNG M29 , INTO A EED TO T, RIGH DFF FRO	127, LEFT INTO MR933/M25, (KWAMASHU HIGHWAY),ALONG M25, GERS, PROCEED TO JOIN M25, ALONGM25, LEFT INTO MALANDELA 5, RIGHT INTO THEN2, ALONG EH N2, LEFT INTO AN ON-RAMP TO LICE STREET, RIGHT INTO MARKET ROAD, RIGHT INTO LEOPOLD RANK NO. 420 ON ETNA LANE. T INTO FIELD STREET, AND PROCEED TO RANK 85 ON FIELD M THE POINT OF ORIGIN AND ALONG P100 UNTIL HHLOLOHHOLO MAINDER OF THE ROUTE, (M27, M25 R102) UNTIL REACHING THE
12.2	21004R2206OA0	0050075 - DURBAN TO MTSHEBHENI AND MANYASENI		
	MR93, RIGHT IN ABOVE. FROM RANK 85 JUNCTION, INTO	TO M27 PASS EMTSHEBHENI POLICE STATION, LEFT INTO F	OAD P1 ONGATE ' (M25) C	D NORTH COAST ROAD, INTO KWAMASHU HIGHWAY (M25), INTO 00 AND PROCEED TO ANY OF DESTINATION POINTS (1.1 TO 1.14) E ROAD, INTO THE WESTERN FREEWAY (N3), RIGHT AT SPAGHETTI IFF RAMP, ALONG THE M25, INTO THE M93, RIGHT INTO M27, PASS
	FROM RANK 420 STREET, INTO C KWAMASHU HIG AND PROCEED	O ON ETNA LANE, LEFT INTO WARWICK AVENUE, RIGHT INTO CANONGATE ROAD, INTO THE WESTERN FREEWAY (N3), RIG SHWAY (M25) OFF-RAMP, ALONG THE M25, INTO MR93, RIGH TO ANY OF THE DESTINATION POINTS (1.1 TO 1.14 ABOVE.	D ALICE	STREET, RIGHT INTO MARKET ROAD, RIGHT INTO LEOPOLD PAGHETTI JUNCTION, INTO THE N2, ALONG THE N2, LEFT INTO M27 PASS EMTSHEBHENI POLICE STATION, LEFT INTO ROAD P100
	NO PASSENGER	N RETURN JOURNEY RS TO BE SET DOWN ALONG THE ROUTE UNTIL HLOLOHHOI IL REACHING HHOLOHHOLO.	_O, BUT	PASSENGERS CAN BE PICKED UP ALONG THE ROUTE (R102, M25,
12.3	FROM ANY OF T HIGHWAY)-2.1 II WARWICKAVEN BRIDGE, INTO U 850F FIELD STF STREET, RIGHT	UE, LEFT INTO ETNA LANE AND PROCEED TO RANK NO. 420 IMNGENI ROAD, RIGHT INTO SOLDIERS' WAY, RIGHT INTO Q REET.2.3 INTO NORTH COAST (R102), PASS CANNAUGHT BR	RIGHT II E, INTO IN ETN UEEN S DGE, IN EET, COI	ITO M27, LEFT INTO MR93/M25, ALONG M25 (KWAMASHU UMGENI ROAD, RIGHT INTO LEOPOLD STREET, RIGHT INTO A LANE.2.2 INTO NORTH COAST ROAD (R102), PASS CANNAUGHT TREET, RIGHT INTO FIELD STREET AND PROCEED TO RANK NO. TO UMNGENI ROAD, INTO SOLDIERS' WAY, RIGHT INTO QUEEN VINUE ALONG FIELD STREET, LEFT INTO LEOPOLD STREET,
12.4	1.1 ENYONI: FRO 1.2 EZIMPONDW 1.3 GAWULA: RC 1.4 KWAGOQA/M 1.5 KWASEME: F 1.6 MZINYATHI: 1.7 MAKHULUSE 1.8 MANTOBELC 1.9 MEME: FROD ALONG P100 TC 1.10 NDWENDW 1.11 NGOZA: FR 1.12 NJOBOYIN ROAD P100, A L 1.13 SIMAMANE TO MTSHEBHEN	FROM KWASEME, ROAD D1608 TO ROAD P100, A LONG ROA FROM KWASEME ROAD D1608 TO MZINYATHI AND RETURN SNI: FROM MAKHULUSENI, UNNAMED ROAD, OR, D1514 TO M D2: FROM MAKHULUSENI, UNNAMED ROAD, OR, D1514 TO M MEME, UNKNOWN ROAD BECOMING ROAD P1510, ALONG M MEME, UNKNOWN ROAD BECOMING ROAD P1510, ALONG M TSHEBHENI AND RETURN E: FROM NDWEDWE, ROAD P715 TO ITS JUNCTION WITH RC OM NGOZA TO MTATA ON UNNAMED ROAD, RETURN TO RC YE: FROM NJOBOYINYE ON ROAD P102, BECOMING ROAD P ONG ROAD P100 TO MTSHEBHENI AND RETURN : FROM SIMAMANE ON ROAD D1513 VIA MANGANGENI ON R UI AND RETURN	HENI AN D RETUR D P716 T D P100 T IKHUZE P100, A P1510 P DAD P100 AD D870 100, INTO OAD D15	D RETURN N O P100, A LONG ROAD P100 TO MTSHEBHENI AND RETURN O MTSHEBHENI AND RETURN TO ROAD P715 INTO ROAD P100 TO MTSHEBHENI AND RETURN LONG ROAD P100 TO MTSHEBHENI AND RETURN ASS TAFAMASI TO ITS JUNCTION WITH ROAD P100, ALONG P100, D, ALONG P100 TO MTSHEBHENI AND RETURN

×	1000			
		transport		GAZETTE
- QL		Department:		LGKZNG18-2020-DEC
		Transport		REGION: ALL
	SASHE	Province of KwaZulu-Natal		REGION. ALL
12.5	2206LS2206LS0	0048940 - DURBAN TO MTSHEBHENI AN	ID MANYASENI (1.1 TO 1.14).	
				D, INTO KWAMASHU HIGHWAY 9M25), INTO MR93, NY OF DESTINATION POINTS (1.1 TO 1.14) ABOVE.
	SPAGHETTI JUN		OLD STREET, INTO CANONGATE ROAD, INTO NTO M27, PASS EMTSHEBHENI POLICE STATIC	
		URNEY NO PASSENGERS TO BE SET D 02, M25, M27, P100) UNTIL REACHING H		D, BUT PASSENGERS CAN BE PICKED UP ALONG
		OUND TRIP DURBAN, NO PASSENGERS	N ONLY AT DESIGNATED TAXI RANK OR TAXI MAY BE PICKED UP EN ROUTE FROM ENTERI	STOP, WHICH SHALL EXCLUDE BUS STOPS. NG HHOLOHHOLO, UNTIL REACHING ETNA LANE
	3. ON THE RETU	IRN TRIP TO NDWEDWE, NO PASSENG ANKING ON PRIVATE PROPERTY IS NO	ERS MAY BE SET DOWN UNTIL REACHING HHO PERMITTED WITHOUT WRITTEN PERMISSION	DLOHHOLO. I ON THE LANDLORD, A COPY OF WHICH MUST BE
	5. WITHOUT HAY OF ACT 22 OF 2	VING ENTERED INTO AN AGREEEMENT	WITH OTHER OPERATORS ON A COMMON RC IN OF PASSENGERS ON SUCH ROUTE IS NOT	DUTE, AS CONTEMPLATED BY SECTION 88(2)(B) PERMITTED. A COPY OF SUCH AGREEMENT
	6. AT RANKS, W			ED IN THE DEMARCATED AREA MAY OCCUPY THE
12.6	2. FROM TRANS		IETRO AND MANYASENI TO DURBAN (FORWARD JOU I.14), TO ROAD P100, RIGHT INTO M27, LEFT IN	
	2.1. INTO NORT	H COAST ROAD (R102), PASS CANNAUC NTO ETNA LANE AND PROCEED TO RA	HT BRIDGE, INTO UMGENI ROAD, RIGHT INTO	LEOPOLD STREET, RIGHT INTO WARWICK
	2.2. INTO NORT		HT BRIDGE, INTO UMGENI ROAD, RIGHT INTO	SOLDIERS' WAY, RIGHT INTO QUEEN STREET,
	2.3. INTO NORT STREET, PROCI	H COAST (R102), PASS CANNAUGHT BF	IDGE, INTO UMGENI ROAD, INTO SOLDIERS' W NTINUE ALONG FIELD STREET, LEFT INTO LEG	VAY, RIGHT INTO QUEEN STREET, RIGHT IN FIELD OPOLD STREET, RIGHT INTO WARWICK AVENUE,
12.7	2206OA2206OA0	00050072 - INANDA TO INANDA		
	1.1. ENYONI: FR 1.2. EZIMPONDV 1.3. GAWULA: R 1.4. KWAGOQO RETURN	OM ENYONI D1613 TO JUNCTION OF P VENI: ROAD P716 JUNCTION WITH P100 OAD D1543, NGONWENI, P100 TO MTSH / MSILILI: FROM KWAGOQO D869 TO EZ	IMPONDWENI ON ROAD P716, ROAD P716 TO	P100, A LONG ROAD P100 TO MTSHEBHENI AND
	1.6. MZINYATHI: 1.7. MAKHULUS	FROM KWASEME ROAD D1608 TO MZII	D P100, A LONG ROAD P100 TO MTSHEBHENI; IYATHI AND RETURN; OAD, OR, D1514 TO MKHUKUZE TO ROAD P71	
	1.9. MEME: FRO		ROAD P715 TO ROAD P100, A LONG ROAD P1 ROAD P1510, A LONG P1510 PASS TAFAMASI	00 TO MTSHEBHENI; AND RETURN. TO ITS JUNCTION WITH ROAD P100, A LONG P100
	1.10.NDWEDWE 1.11. NGOZA: FF 1.12. NJOBOYIN	: FROM NDWEDWE, ROAD P715 TO ITS ROM NGOZA TO MATATA ON UNNAMED YE: FROM NJOBOYINYE ON ROAD P102		
	1.13. SIMAMANE TO MTSHEBHEN	II AND RETURN.	A MANGANGENI ON ROAD D1513 BECOMING R	OAD P715 INTO ROAD P100, A LONG ROAD P100
	1.14. KHUSANE:	A3827 IS FROM D870 TO KHUSANE AN	THEN JOINING D1606 AT PHAPHAMA AND CA	ARRIES ON TO P100 AT MANYASENI AND RETURN.

		transport Department: Transport Province of KwaZulu-Natal		GAZETTE LGKZNG18-2020-DEC REGION: ALL
	SAUNE			
1) 3)	Applicant: G BF ID NO. 5001125		2) 4)	Gazette Number: LGKZNG18-2020-DEC Applicant Address: PO BOX 699 VERULAM 4340
5)	Existing Licence ID NO. NOT APP	e Holder: NOT APPLICABLE PLICABLE	6)	Existing Licence Holder Address: NOT APPLICABLE
7)	Type of applicat	ion: NEW OPERATING LICENCE	8)	Operating Licence Number: NOTAVAILABLE
9)	Vehicle Type: M	INIBUS	10)	1 X 13 (SEATED) + 0 (STANDING)
11)	Region: GREAT	ERNORTH		
12.1	5.1. FROM IREL/ SHALIMAR ROA RIGHT INTO BAI 5.2.FROM IRELA 5.1.5.3.FROM IR	D, JOINING CEMETARY ROAD, TURN RIGHT INTO P100, TU .COM STREET AND RANK AT MARKET PLAZA AND RETUF ND STREET TAXI RANK PROCEED TOWARDS BP GARAGI	JRN LEFT F N VIA THE E, TURN RIG DS BP GAR	GHT INTO INANDA ROAD, TURN RIGHT R102, FROM R102 SAME AS AGE, JOINING OLD MIAN ROAD (M27), TURN LEFT N2, TURN LEFT
12.2	FROM IRELAND INTO SHALIMAR TO TONGAAT T/ FROM IRELAND PROCEED TO TO	BECOMING CEMETARY ROAD, TURN RIGHT INTO P100, T XXI RANK AND RETURN VIA THE SAME ROUTE. TAXI RANK PROCEED STRAIGHT UP TO BP GARAGE, TUI DNGAAT, LEFT INTO MARKET LANE TO TONGAAT TAXI R/	TURN LEFT RN RIGHT II	N RIGHT INTO MOSS STREET AT FOUR WAY STOP, TURN RIGHT INTO R102, PROCEED TO TONGAAT, TURN LEFT TO MARKET LANE NTO INANDA ROAD, AT THE ROBOT, TURN RIGHT INTO R102 AND ETURN VIA THE SAME ROUTE.
12.3	FROM NDWEDW COTTONLANDS IRELAND STREE JOINING M41 EI TURN LEFT GRE ALTERNATIVE FROM M41, TUR PRINCE EDWAR NDWEDWE COL TURN LEFT INTC RIGHT M4 AND I	ET, TURN AROUND AT THE RANK AND PROCEED STRAIGH THER TURN LEFT INTO N2 SOUTHBOUND, LEFT NORTH C EY STREET, TURN RIGHT PRINCE EDWARD STREET AND N LEFT M4, JOINING STANGER STREET, TURN RIGHT INT D STREET AND RANK3.2.FROM NDWEDWE MISSION ON I IRT, COTTONLANDS, CANELANDS, TURN RIGHT INTO CER D IRELAND STREET, TURN AROUND AT THE RANK AND PI FROM M4 SAME AS 3.1.	DMING SHA HT ON IREL COAST ROA RANK TO ORDINAI D1514, TUR METARY RO	T, PASS NDWEDWE TAXI RANK, NDWEDWE COURT, LIMAR ROAD, TURN LEFT, PASS MOSS STREET, TURN LEFT INTO AND STREET, TURN RIGHT INTO INANDA ROAD, TURN LEFT R102, D BECOMING UMGENI ROAD, TURN RIGHT LEOPOLD STREET, NCE ROAD, TURN LEFT INTO GREY STREET, TURN RIGHT INTO N LEFT P100, PROCEED STRAIGHT TO NDWEDWE TAXI RANK, DAD BECOMING SHALIMAR ROAD, TURN LEFT INTO MOSS STREET, FRAIGHT ON IRELAND STREET, JOINING OLD MAIN ROAD (M27),
12.4	FROM IRELAND LEFT N2 SOUTH	BOUND, LEFT INTO INANDA ROAD / UMGENI ROAD, OFF-	RAMP, STR	RIGHT INTO INANDA ROAD, TURN LEFT R102, JOINING M41, TURN AIGHT INTO UMGENI SERVICE ROAD, TURN RIGHT INTO UMGENI D AND RANK, RETURN BACK TO VERULAM TAXI RANK ON THE
12.5	FROM IRELAND RIGHT INTO SHA DUIKER ROAD, I TURN AROUND, OR FROM IRELAND	ALIMAR ROAD, TURN LEFT INTO CEMETARY ROAD, LEFT LEFT INTO NYALA ROAD, RIGHT INTO LARSON ROAD, BE AND BACK TO P100 AND RETURN TO VERULAM TAXI RAI STREET TAXI RANK PROCEED TO BP GARAGE, TURN RIG	P100, LEFT Coming Ne NK on the Ght into II	JANDA ROAD, AT ROBOT TURN RIGHT INTO R102, TURN LEFT INTO
	RIGHT INTO LAP PARK ROAD BA	SON ROAD BECOMING NEW GLASGLOW ROAD, TURN LE CK TO P100 AND RETURN TO VERULAM TAXI RANK ON TH	EFT P100, T	EFT INTO DUIKER ROAD, TURN LEFT INTO NYALA ROAD, TURN URN LEFT INTO PARK STATION ROAD, TURN AROUND ON STATION DUTE.
12.6	FROM IRELAND ROAD, TURN LE LEFT D1514, TU OR FROM IRELAND PASS CANELAN	FT AT CEMETARY ROAD, TURN LEFT AT P100, PASS CAN RN AROUND AT D1570 AND RETURN TO VERLAM ON THE STREET TAXI RANK PROCEED TOWARDS BP GARAGE, T	ELANDS, C SAME ROU URN RIGHT	STREET, AT THE FOURWAY STOP TURN RIGHT INTO SHALIMAR OTTONLANDS, NDWEDWE COURT, NDWEDWE TAXI RANK, TURN JTE. INTO INANDA ROAD, TURN RIGHT INTO R102, TURN LEFT AT P100, RN LEFT D1514, TURN AROUND AT D1570, AND RETURN TO
12.7	2206U22206U20 FROM IRELAND INTO SHALIMAR SCHOOL, TURN FROM IRELAND	0047633 - VERULAM TO MORELAND STREET TAXI RANK PROCEED TO ROBOT AT MOSS STRI ROAD JOINING CEMETARY ROAD, TURN RIGHT P100, ST AROUND AT D575 AND RETURN TO VERULAM TAXI RANK STREET TAXI RANK PROCEED STRAIGHT TO BP GARAGI	RAIGHT TO ON THE S E, TURN RIG	RIGHT INTO MOSS STREET, AT FOUR WAY STOP, TURN RIGHT) JOIN WICK STREET (P99), PASSING BARRS FLAT, UMDLOTI AME ROUTE. GHT INTO INANDA ROAD, TURN RIGHT INTO R102, TURN RIGHT) AT D575 AND RETURN TO VERULAM TAXI RANK ON THE SAME
12.8	FROM IRELAND INTO SHALIMAR ROUTEFROM IR P100, TURN LEF	ROAD, TURN LEFT INTO CEMETARY ROAD, TURN LEFT F ELAND STREET TAXI RANK PROCEED STRAIGHT TO BP O T L368 AND RETURN TO VERULAM TAXI RANK ON THE SA	P100, TURN GARAGE, TI	URN RIGHT INTO MOSS STREET, AT FOUR WAY STOP TURN RIGHT LEFT L368 AND RETURN TO VERULAM TAXI RANK ON THE SAME JRN RIGHT INTO INANDA ROAD, TURN RIGHT R102, TURN LEFT E.
12.9	FROM IRELAND JOINING MISSIC		MING ESTU	RIGHT INTO MOSS STREET, TURN RIGHT INTO RUSSOM STREET, JARY DRIVE, TURN LEFT INTO RUSSOM STREET, TURN LEFT INTO XI RANK.

	transport Department: Transport Province of KwaZulu-Nata	AI GAZETTE LGKZNG18-2020-DEC REGION: ALL
12.10	SHALIMAR ROAD, TURN LEFT INTO CEMETARY ROAD TO JOIN D1515, TURN RIGHT INTO P713, TURN LEFT RIGHT INTO CEMETARY ROAD, JOINING SHALIMAR R VERULAM TAXI RANK. FROM IRELAND STREET TAXI RANK PROCEED STRAI TURN LEFT EITHER AT D1601, D1574, ANOTHER LEFT	NTAPHUKA / SMAMANE DBOT AT MOSS STREET, TURN RIGHT INTO MOSS STREET, AT FOUR WAY STOP TURN RIGHT INTO D, TURN LEFT P100, TURN LEFT EITHER AT D1601, D1574 (ANOTHER LEFT AT D1600) AND D1600 P100, TURN AROUND AT THE NDWEDWE TAXI RANK ON P100, PROCEED ON P100 AND TURN OAD, TURN LEFT INTO MOSS STREET, TURN LEFT INTO IRELAND STREET AND RANK AT THE IGHT UP TO BP GARAGE, TURN RIGHT INTO INANDA ROAD, TURN RIGHT R102, TURN LEFT P100, AT D1600 AND D1600 TO JOIN D1515, TURN RIGHT P713, TURN AROUND AT THE NDWEDWE TAXI R102, TURN LEFT INTO INANDA ROAD, TURN STREET TAXI RANK AND RANK
12.11	RUSSOM STREET, TURN RIGHT INTO TODD STREET, NEAR UMDLOTI RIVER BRIDGE, TURN AROUND AT TH STREET TAXI RANK, PROCEED STRAIGHT, TURN RIG	DBOT AT MOSS STREET, TURN RIGHT INTO MOSS STREET, AT FOURWAY STOP, TURN LEFT INTO BECOMING P98, TURN RIGHT P521, TURN LEFT INTO UMFOLOSI SETTLEMENT, ACCESS ROAD HE SETTLEMENT AND RETURN TO VERLAM TAXI RANK ON THE SAME ROUTE. FROM IRELAND HT INTO TODD STREET, BECOMING P98, TURN RIGHT P521, TURN LEFT INTO UMFOLOSI E), TURN AROUND AT THE SETTLEMENT AND RETURN TO VERULAM TAXI RANK ON THE SAME
12.12	SHALIMAR ROAD, TURN LEFT AT CEMETARY ROAD, TO VERULAM TAXI RANK ON THE SAME ROUTE. FRO	DBOT AT MOSS STREET, TURN RIGHT INTO MOSS STREET, AT FOURWAY STOP, TURN RIGHT AT TURN LEFT AT P100, TURN RIGHT D1653, TURN LEFT D865, TURN AROUND AT D864 AND RETURN M IRELAND STREET TAXI RANK, PROCEED STRAIGHT UP TO BP GARAGE, TURN RIGHT INTO 30, TURN RIGHT D1653, TURN LEFT D865, TURN AROUND AT D864 AND RETURN TO VERULAM
12.13	JOINING SHALIMAR ROAD, TURN LEFT INTO MOSS S' TURN LEFT M41, TURN LEFT AT UMHLANGA ROCKS I SAME ROUTE. FROM NDWEDWE TAXI RANK PROCEED STRAIGHT O	ROCKS IN P100, PASSING MAVELA, COTTONLANDS, CANELANDS, TURN RIGHT CEMETARY ROAD, TREET, TURN RIGHT INTO IRELAND STREET, JOINING OLD MAIN ROAD (M27), TURN RIGHT N2, DRIVE, TURN LEFT AT RIDGE ROAD, INTO UMHLANGA ROCKS TAXI RANK AND RETURN VIA THE IN P100, PASSING MAVELA, COTTONLANDS, CANELANDS, TURN RIGHT R102, JOINING M41, TURN IDGE ROAD INTO UMHLANGA ROCKS TAXI RANK AND RETURN VIA THE SAME ROUTE.
12.14	SHALIMAR ROAD, TURN LEFT INTO CEMETARY ROAD (P530), JOINING P239, TURN AROUND AT THE DAM'S FROM IRELAND STREET TAXI RANK PROCEED TO BF	DBOT AT MOSS STREET, TURN RIGHT INTO MOSS STREET, AT FOURWAY STOP, TURN RIGHT INTO D, TURN LEFT INTO P100, TURN LEFT INTO NEW GLASGOW ROAD BECOMING LARSON ROAD GATE AND RETURN TO VERULAM TAXI RANK ON THE SAME ROUTE.OR V GARAGE, TURN RIGHT INTO INANDA ROAD, AT THE ROBOT TURN RIGHT INTO R102, TURN LEFT DECOMING LARSON ROAD (P530), JOINING P239, TURN AROUND AT THE DAM'S GATE AND

		transport Department: Transport		GAZETTE LGKZNG18-2020-DEC	
	ALSOURCE SAUE	Province of KwaZulu-Natal		REGION: ALL	
1) 3)	Applicant: G BF ID NO. 5001125		2) 4)	Gazette Number: LGKZNG18-2020-DEC Applicant Address: PO BOX VERULAM 4990	
5)	Existing Licence ID NO. NOT APP	e Holder: NOT APPLICABLE PLICABLE	6)	Existing Licence Holder Address: NOT APPLICABLE	
7)	Type of applicat	tion: NEW OPERATING LICENCE	8)	Operating Licence Number: NOTAVAILABLE	
9)	Vehicle Type: M		10)	1 X 13 (SEATED) + 0 (STANDING)	
11)	Region: GREAT				
12.1	12.1 2206U222027Q10047630 - VERULAM TO STANGER 5.1. FROM IRELAND STREET TAXI RANK PROCEED TO ROBOTS AT MOSS STREET, TURN RIGHT INTO MOSS STREET AT FOUR WAY STOP, TURN RIGHT SHALIMAR ROAD, JOINING CEMETARY ROAD, TURN RIGHT INTO P100, TURN LEFT R102, TURN LEFT INTO CHIEF ALBERT LUTHULI STREET, TURN RIGHT INTO BALCOM STREET AND RANK AT MARKET PLAZA AND RETURN VIA THE SAME AS ABOVE 5.2.FROM IRELAND STREET TAXI RANK PROCEED TOWARDS BP GARAGE, TURN RIGHT INTO INANDA ROAD, TURN RIGHT R102, FROM R102 SAME AS 5.1.5.3.FROM IRELAND STREET TAXI RANK PROCEED STRAIGHT TOWARDS BP GARAGE, JOINING OLD MIAN ROAD (M27), TURN LEFT N2, TURN LEFT R74, TURN LEFT INTO KING GEORGE ROAD, TURN LEFT KMARKET PLAZA RANK AND RETURN ON THE SAME ROUTE				
12.2	2206U22202H100047629 - VERULAM TO TONGAAT FROM IRELAND STREET TAXI RANK PROCEED TO ROBOT AT MOSSS STREET, TURN RIGHT INTO MOSS STREET AT FOUR WAY STOP, TURN RIGHT INTO SHALIMAR BECOMING CEMETARY ROAD, TURN RIGHT INTO P100, TURN LEFT INTO R102, PROCEED TO TONGAAT, TURN LEFT TO MARKET LANE TO TONGAAT TAXI RANK AND RETURN VIA THE SAME ROUTE. FROM IRELAND TAXI RANK PROCEED STRAIGHT UP TO BP GARAGE, TURN RIGHT INTO INANDA ROAD, AT THE ROBOT, TURN RIGHT INTO R102 AND PROCEED TO TONGAAT. LEFT INTO MARKET LANE TO TONGAAT TAXI RANK AND RETURN VIA THE SAME ROUTE.				
12.3	2206U22206LS0	0047628 - NDWEDWE TO DURBAN			
	FROM NDWEDWE MISSION ON D1514, TURN RIGHT INTO P100, PROCEED STRAIGHT, PASS NDWEDWE TAXI RANK, NDWEDWE COURT, COTTONLANDS, CANELANDS, TURN RIGHT INTO CEMETARY ROAD BECOMING SHALIMAR ROAD, TURN LEFT, PASS MOSS STREET, TURN LEFT INTO IRELAND STREET, TURN AROUND AT THE RANK AND PROCEED STRAIGHT ON IRELAND STREET, TURN RIGHT INTO INANDA ROAD, TURN LEFT R102, JOINING M41 EITHER TURN LEFT INTO N2 SOUTHBOUND, LEFT NORTH COAST ROAD BECOMING UMGENI ROAD, TURN RIGHT LEOPOLD STREET, TURN LEFT GREY STREET, TURN RIGHT PRINCE EDWARD STREET AND RANK ALTERNATIVE FROM M41, TURN LEFT M4, JOINING STANGER STREET, TURN RIGHT INTO ORDINANCE ROAD, TURN LEFT INTO GREY STREET, TURN RIGHT INTO PRINCE EDWARD STREET AND RANK3.2.FROM NDWEDWE MISSION ON D1514, TURN LEFT P100, PROCEED STRAIGHT TO NDWEDWE TAXI RANK, NDWEDWE COURT, COTTONLANDS, CANELANDS, TURN RIGHT INTO CEMETARY ROAD BECOMING SHALIMAR ROAD, TURN LEFT INTO MOSS STREET, TURN LEFT INTO M3 STREET, TURN AROUND AT THE RANK AND PROCEED STRAIGHT ON IRELAND STREET, JOINING OLD MAIN ROAD (M27), RIGHT M4 AND FROM M4 SAME AS 3.1.				
12.4	FROM IRELAND LEFT N2 SOUTH	BOUND, LEFT INTO INANDA ROAD / UMGENI ROAD, OFF-I	RAMP, STR	I RIGHT INTO INANDA ROAD, TURN LEFT R102, JOINING M41, TURN AIGHT INTO UMGENI SERVICE ROAD, TURN RIGHT INTO UMGENI D AND RANK, RETURN BACK TO VERULAM TAXI RANK ON THE	
12.5	FROM IRELAND RIGHT INTO SHA DUIKER ROAD, I	ALIMAR ROAD, TURN LEFT INTO CEMETARY ROAD, LEFT	P100, LEFT COMING NE	RIGHT INTO MOSS STREET, AT THE FOPURWAY STOP, TURN NEW GLASGLOW ROAD BECOMING LARSON ROAD, LEFT INTO EW GLASGLOW ROAD, LEFT P100, LEFT INTO STATION PARK ROAD, SAME ROUTE.	
	FROM IRELAND P100, TURN LEF RIGHT INTO LAF	T INTO NEW GLASGLOW ROAD BECOMING LARSON ROA	D, TURN LI EFT P100, T	NANDA ROAD, AT ROBOT TURN RIGHT INTO R102, TURN LEFT INTO EFT INTO DUIKER ROAD, TURN LEFT INTO NYALA ROAD, TURN 'URN LEFT INTO PARK STATION ROAD, TURN AROUND ON STATION OUTE.	
12.6	2206U22206U20	0047627 - VERULAM - NDWEDWE MISSION			
	ROAD, TURN LE LEFT D1514, TU OR	FT AT CEMETARY ROAD, TURN LEFT AT P100, PASS CAN RN AROUND AT D1570 AND RETURN TO VERLAM ON THE	ELANDS, C SAME ROU		
	PASS CANELAN			FINTO INANDA ROAD, TURN RIGHT INTO R102, TURN LEFT AT P100, RN LEFT D1514, TURN AROUND AT D1570, AND RETURN TO	
12.7	FROM IRELAND INTO SHALIMAR SCHOOL, TURN FROM IRELAND	ROAD JOINING CEMETARY ROAD, TURN RIGHT P100, ST AROUND AT D575 AND RETURN TO VERULAM TAXI RANK STREET TAXI RANK PROCEED STRAIGHT TO BP GARAGE	RAIGHT TO ON THE S E, TURN RI	RIGHT INTO MOSS STREET, AT FOUR WAY STOP, TURN RIGHT) JOIN WICK STREET (P99), PASSING BARRS FLAT, UMDLOTI AME ROUTE. GHT INTO INANDA ROAD, TURN RIGHT INTO R102, TURN RIGHT D AT D575 AND RETURN TO VERULAM TAXI RANK ON THE SAME	
12.8	FROM IRELAND INTO SHALIMAR ROUTEFROM IR P100, TURN LEF	ROAD, TURN LEFT INTO CEMETARY ROAD, TURN LEFT F ELAND STREET TAXI RANK PROCEED STRAIGHT TO BP C T L368 AND RETURN TO VERULAM TAXI RANK ON THE S/	9100, TURN GARAGE, T	URN RIGHT INTO MOSS STREET, AT FOUR WAY STOP TURN RIGHT I LEFT L368 AND RETURN TO VERULAM TAXI RANK ON THE SAME URN RIGHT INTO INANDA ROAD, TURN RIGHT R102, TURN LEFT E.	
12.9	FROM IRELAND JOINING MISSIC		MING EST	RIGHT INTO MOSS STREET, TURN RIGHT INTO RUSSOM STREET, JARY DRIVE, TURN LEFT INTO RUSSOM STREET, TURN LEFT INTO XI RANK.	

		transport Department: Transport Province of KwaZulu-Nata	al	GAZETTE LGKZNG18-2020-DEC REGION: ALL
12.10	FROM IRELAND SHALIMAR ROA TO JOIN D1515, RIGHT INTO CEI VERULAM TAXI FROM IRELAND TURN LEFT EIT	D, TURN LEFT INTO CEMETARY ROAD TURN RIGHT INTO P713, TURN LEFT METARY ROAD, JOINING SHALIMAR F RANK. STREET TAXI RANK PROCEED STRA HER AT D1601, D1574, ANOTHER LEFT PROCEED ON P100 AND TURN RIGHT	DBOT AT MOSS STREET, TURN RIGHT INTO MOS , TURN LEFT P100, TURN LEFT EITHER AT D160 P100, TURN AROUND AT THE NOWEDWE TAXI R OAD, TURN LEFT INTO MOSS STREET, TURN LE IGHT UP TO BP GARAGE, TURN RIGHT INTO INA AT D1600 AND D1600 TO JOIN D1515, TURN RIG	
12.11	FROM IRELAND RUSSOM STREE NEAR UMDLOTI STREET TAXI R	ET, TURN RIGHT INTO TODD STREET, RIVER BRIDGE, TURN AROUND AT TI ANK, PROCEED STRAIGHT, TURN RIG		RIGHT P521, TURN LEFT INTO UMFOLOSI
12.12	FROM IRELAND SHALIMAR ROA TO VERULAM TA INANDA ROAD,	D, TURN LEFT AT CEMETARY ROAD, AXI RANK ON THE SAME ROUTE. FRO		
12.13	FROM NDWEDW JOINING SHALIM TURN LEFT M41 SAME ROUTE. FROM NDWEDW	MAR ROAD, TURN LEFT INTO MOSS S I, TURN LEFT AT UMHLANGA ROCKS I VE TAXI RANK PROCEED STRAIGHT C	IN P100, PASSING MAVELA, COTTONLANDS, CAN TREET, TURN RIGHT INTO IRELAND STREET, JO DRIVE, TURN LEFT AT RIDGE ROAD, INTO UMHL	VINING OLD MAIN ROAD (M27), TURN RIGHT N2, ANGA ROCKS TAXI RANK AND RETURN VIA THE NELANDS, TURN RIGHT R102, JOINING M41, TURN
12.14	FROM IRELAND SHALIMAR ROA (P530), JOINING FROM IRELAND INTO P100, TUR	.D, TURN LEFT INTO CEMETARY ROAD I P239, TURN AROUND AT THE DAM'S I STREET TAXI RANK PROCEED TO BR	DBOT AT MOSS STREET, TURN RIGHT INTO MOS 0, TURN LEFT INTO P100, TURN LEFT INTO NEW GATE AND RETURN TO VERULAM TAXI RANK OI 7 GARAGE, TURN RIGHT INTO INANDA ROAD, AT SECOMING LARSON ROAD (P530), JOINING P239	N THE SAME ROUTE.OR THE ROBOT TURN RIGHT INTO R102, TURN LEFT

	Application Num	transport Department: Transport Province of KwaZulu-Natal			
	Application Num	Transport			
~	Application Num	Province of KwaZulu Notel			
	Application Num	Province of Kwazulu-Natai		REGION: ALL	
1) A		iber: APP0126337	2)	Gazette Number: LGKZNG18-2020-DEC	
	Applicant: SS M D NO. 73092805 Association: NO		4)	Applicant Address: P O BOX 134 MAHLABATHINI	
	Existing Licence D NO. 67112853	e Holder: ME MPUNGOSE 195089	6)	3865 Existing Licence Holder Address: DECEASED 2957	
7) T	vpe of applicati	ion: DECEASED TRANSFER	8)	Operating Licence Number: LGKZN0803000392	
1	/ehicle Type: Mi		10)	1 X 15 (SEATED) + 0 (STANDING)	
	Region: ZULULA				
12.1	22076I2209QU10	151384 - NONGOMA TO MANDENI			
	FROM NONGOMA TAXI RANK TURN (R) JOINING ROAD R66 TO ULUDI, NO PICK-UP. PROCEED TO THE JUNCTION, TURN (L) AND PROCEED TO MELMOTH (DROP CAN BE MADE, NO PICK-UP) AND PROCEED ALONG THE SAME ROAD BUT RETURN TO BE R34 TO NDUNDULE WHERE THE ROAD BECOME R66 AND REACH ESHOWE, (DROP OFF IS MADE NO PICK-UP) AND PROCEED TO GINGINDLOVU AND TURN (R) ALONG RD R102 TO DARNAL. TURN (R) TO ROAD R258 VIA AMATIKULU DROP OFF NO PICK UPS AND PROCEED TO ISITHEBE ON THE SAME ROAD, OFF LOADING IS MADE AND PROCEED TO MANDENI TAXI RANK WHERE PASSENGERS WILL BE PICKED UP IN RETURN TRIP.				
12.2	22076I1205GJ101	151381 - NONGOMA TO JOHANNESBURG			
	FROM NONGOMA TAXI RANK TURN LEFT AT JUNCTION ALONG ROAD R618 PROCEED STRAIGHT ALONG THE MAIN ROAD PASS NGOME BEFORE VRYHIED TURN LEFT INTO ROAD R69 AND CROSS OVER R34 AND REACH T JUNCTION TAK LEFT ON ROAD R33 TO DUNDEE. AT BLOOD RIVER TURN RIGHT TO ROAD R34 PROCEED STRAIGHT ALONG THE MAIN ROAD PASS UTRECHT (NO PICK OR DROP) AND PROCEED TO NEWCASTLE T JUNCTION TURN RIGHT ALONG N11 PROCEED STRAIGHT TO VOLKRUST AS OUR REFRESTMENT POINT (NO PASSENGERS TO BE PICKED UP) AND PROCEED TO THE ROBOTS TURN LEFT ALONG ROAD R23 TO HEILDELBERG PROCEED STRAIGHT ALONG THE MAIN ROAD PAST BELFOUR (DROP CAN BE MADE AT BELFOUR NO PICK UPS) AND PROCEED BEFORE REACHING HEILDELBERG CROSS OVER N3 SUBWAY AND TURN RIGHT ENTERING N3 HIGHWAY TO JOHANNESBURG PROCEED STRAIGHT ALONG THE MAIN ROAD PASS BOKSBURG REACHING VOSLOORUS (NO PICK OR DROP IS MADE) AND EXIT LEFT ROAD M2 TO THE CITY, WHEN IN TOWN LEFT FROM M2 AND TAKE RISSIK STREET AND TURN RIGHT AT THE ROBOTS TURN RIGHT ALONG WANDERERS STREET AND TURN LEFT TURN LEFT TO THE TAXI CITY AS OUR DESTINATION, LOAD WILL BE TAKEN AND RETURN ALONG THE SAME ROUTE. NO DROP WILL BE MADE UNTIL REACHING MOSLOGOMA MAGISTERIAL DISTRICT.				
12.3	,	151382 - NONGOMA TO HLABISA		-	
		A TAXI RANK TURN (L) TO MAIN ROAD AND TURN (R) ALC BE MANDE ALONG THIS ROUTE).	DNG (R618)	VIA BUXEDEN TO APPROVED TAXI RANK IN HLABISA (NO PICK OR	
12.4		151386 - NONGOMA TO ULUNDI.			
		I RANK IN ULUNDI WHERE LOAD OFF PASSENGERS WILL		ED TO ULUNDI, AT THE SECOND ROBOT, TURN LEFT INTO D UP AT THE RANK IN RETURN (DROP AND PICK UP WILL BE MADE	
12.5	22076I1205CN10	151387 - NONGOMA TO VOSLOORUS.			
	VRYHEID TURN I TURN RIGHT INT JUNCTION TURN PROCEED TO RO PICK UPS) ON PF BE DROPPED OF	LEFT INTO ROAD R69 AND CROSS OVER R34 REACHING TO ROAD R34 PROCEED STRAIGHT ALONG THE MAIN RO. I RIGHT ALONG N11 PROCEED STRAIGHT TO VOLKRUST DBOTS TURN LEFT ALONG ROAD R23 TO HEIDELBURG P ROCEEDING JUST BEFORE HEIDELBURG CROSS OVER N F, TURR RIGHT AND ENTER N3 HIGHWAY TO JOHANNES IOSS OVER TO ROBOTS TO THE APPROVED TAXI RANK /	T JUNCTIO AD PASS U AS OUR RI ROCEED S N3 SUBWAY SBURG. AT	ED STRAIGHT ALONG THE MAIN ROAD PASS NGOME BEFORE N TAKE LEFT ALONG ROAD R33 TO DUNDEE AT BLOOD RIVER TRECHT (NO PICK UP OR DROP) AND PROCEED TO NEWCASTLE T EFREHMENT POINT (NO PASSENGERS WILL BE PICKED UP) AND TRAIGHT TO BELFOUR (DROP CAN BE MADE AT BELFOUR, NO ', DROP CAN BE MADE AT HEILDELBURG IF NO PASSENGERS TO BOKSBURG VOLKRUST TURN LEFT ALONG BARRY MARIAN IN WITH A LOAD ALONG THE SAME ROUTE (NO PICK UPS TO BE	
12.6	220761220744101	51388 - NONGOMA TO MTUBATUBA:			
		518, CROSS OVER N2 TO MTUBATUBA TAXI RANK WHERE		R618 VIA HLABISA, DROP IS MADE (NO PICK-UPS) AND PROCEED DING AND LOADING IS DONE ON RETURN. (NO PICK-UPS SHALL BE	
12.7	22076l21004R100	050355 - NONGOMA TO DURBAN			
	FROM AN APPROVED NONGOMA TAXI RANK, TURN RIGHT TO NONGOMA MAIN ROAD INTO R66, PROCEED ALONG R66 AND PASS ULUNDI AND MELMOTH (NO DROP OR PICK UP WILL BE MADE). PROCEED INTO R34 AND PASS NDUNDULU AND TURN RIGHT INTO R66 AND PASS ESHOWE. FROM ESHOWE TOWN TURN LEFT TO TOTAL GARAGE (WHICH IS REFRESHMENT AREA. NO DROP OR PICK UP WILL BE MADE). PROCEED ALONG R66 AND PASS GINGINDLOVU (NO DROP OR PICK UP WILL BE MADE), AND PROCEED TO DOKODWENI N2 ON-RAMP TURN RIGHT AND JOIN N2 TOLL ROAD, PASS THROUGH UMVOTI PLAZA AND PASS BALLITO AND TURN INTO RIGHT INTO M4 (DROP MAY BE MADE, NO PICKUPS), AND PROCEED ALONG M4 TO DURBAN INTO ORDINANCE ROAD, TURN LEFT INTO SOLDIERS WAY (DROP OFF AT THE KINGS GATE), TURN RIGHT INTO LEOPOLD ROAD REACHING WARWICK AVENUE, TURN RIGHT AND (DROP CAN BE MADE AT MARKET, NO PICK-UPS. PROCEED TO ALBERT ROAD AND TURN RIGHT TO UMNGENI ROAD, AND EXIT LEFT TO OSBORNE STREET AT THE APPROVED TAXI RANK. OFF LOAD, LOAD AND RETURN ALONG THE FORWARD ROUTE IN REVERSE.				
	UMVOTI PLAZA A	D TAXI RANK IN NONGOMA FOLLOW ROUTE AS PER NO.	ROAD, TUP	P TO BALLITO, PROCEED ALONG N2 TOLL ROAD THROUGH IN LEFT AND DROP OFF AT THE DURBAN STATION, PROCEED TO ED ABOVE.	
	ENGEN GARAGE RANK AT OSBOF	ED TAXI RANK IN NONGOMA, PROCEED TO N2 TOLL ROAD E, CROSS OVER TO WARWICK AVENUE, INTO ALICE ROAD INE STREET AND RETURN ALONG ROUTE NUMBER 1 AB	D (DROP W	LEFT INTO N3. PROCEED ALONG N3, EXIT TO M13. DROP-OFF AT ILL BE MADE AT GREY STREET), PROCEED TO AN APPROVED	
12.8	22076I2202BQ100	050359 - NONGOMA TO NEWCASTLE			
	TO R33 ALONG V CAN BE MADE O		UNCTION T		

		transport Department: Transport Province of KwaZulu-Natal		GAZETTE LGKZNG18-2020-DEC REGION: ALL
12.9	22076l2207J5100	050360 - NONGOMA TO VRYHEID		
	FROM NONGOM	IA TAXI RANK, TURN LEFT INTO R618, PRO D R69, PROCEED ALONG TO VRYHEID TA)	CEED ALONG R618 TO NGOME (DROP CAN I I RANK. OFFLOAD, LOAD AND RETURN ALO	BE MADE ONLY), PROCEED ALONG R618 AND NG FORWARD ROUTE IN REVERSE.
12.10	220761220761000	50361 - NONGOMA TO PONGOLA		
	MAGUDU ALONO		CEED ALONG R66 AND PASS MAHLANGASI ONG N2 ROAD, ENTERING TOWN, AND TURN ARD ROUTE IN REVERSE.	
12.11	22076l22077Z10	050362 - NONGOMA TO MKHUZE		
	LEFT ALONG P2	34, AND PASS EKUTHOKOZENI (PICK-UP MKHUZE MAIN ROAD AND TURN LEFT TO	S IS MADE SUBJECT TO CONDITION 5 BELOW	E RIGHT ALONG R618 AT SIPHAMBANWENI, TURN W), PROCEED ALONG P234 TO N2 AND CROSS AD AND LOAD RETURN ALONG THE FORWARD
12.12	22076l11008Z10	050364 - NONGOMA TO JOHANNESBURG		
	AND PASS VRY PICK UP OR DRO PICK), TURN LEI INTO N3 SUBWA AND TURN LEFT	HEID AND CROSS OVER INTO R33; AT BLC OP WILL BE MADE). AT NEWCASTLE TURN FT INTO R23 AND PROCEED TO STANDER Y AND TURN RIGHT INTO N3. PROCEED A TINTO M2. PROCEED ALONG M2 AND TUR	OD RIVIER T JUNCTION TURN RIGHT INTO R RIGHT INTO N11. PROCEED ALONG N11 TO FON, HEIDELBERG AND BALFOUR (DROP CA LONG N3 TO JOHANNESBURG, AND PASS B	ED ALONG R618 INTO R69. PROCEED ALONG R69 (34, AND PASS UTRECHT AND NEWCASTLE (NO VOLKRUST (REFRESHMENT POINT) (NO PICK UP N BE MADE, NO PICKS UPS), AND PROCEED OKSBURG, VOSLOORUS (NO PICK OR DROP) IANS STREET, TURN RIGHT INTO WANDERERS THE FORWARD ROUTE IN REVERSE.
12.13	220761220761000	50366 - NONGOMA TO MAPHOPHOMA		
	LEFT INTO D185 PASS MPUMALA BACK INTO D18	5 TO EKUVUKENI AREA AND RETURN BAC NGA AREA AND RETURN BACK INTO D18 10. PROCEED ALONG D1810 AND PASS H	K INTO D1810. PROCEED ALONG D1810 AND	URN LEFT INTO D1810 TO MAPHOPHOMA. TURN D TURN RIGHT INTO D1853 TO SHELEZA AND INTO D1903 TO DABHAZI AREA AND RETURN HLABISA AND PROCEED TO MAPHOPHOMA
12.14	220761220761000	50367 - NONGOMA TO BUXEDEN		
				01 TO ESIKHOKHWANENI, TURN RIGHT INTO D1810, TURN RIGHT INTO R66 INTO NONGOMA
	TO R618 AND PF	ED TAXI RANK IN NONGOMA UP TO R618 F	LEFT INTO D2032 TO MTHWADLANA AREA A	1857 TO DONGOTHULI AREA, AND RETURN BACK AND RETURN BACK INTO R618 TO BUXEDEN TAXI

		transport Department: Transport Province of KwaZulu-Natal		GAZETTE LGKZNG18-2020-DEC REGION: ALL
1)	Application Nun	nber: APP0126339	2)	Gazette Number: LGKZNG18-2020-DEC
3)	Applicant: SS M ID NO. 73092805 Association: MA		4)	Applicant Address: P O BOX 134 MAHLABATHINI 3865
5)	Existing Licence ID NO. 67112853	e Holder: ME MPUNGOSE 195089	6)	Existing Licence Holder Address: DECEASED 2957
7)	Type of applicat	ion: DECEASED TRANSFER	8)	Operating Licence Number: LGKZN0803001303
9)	Vehicle Type: M	INIBUS	10)	1 X 15 (SEATED) + 0 (STANDING)
11)	Region: ZULULA	AND		
12.1	FROM ULUNDI P BIYELA STREET			O KIND DINIZULU HIGHWAY (R66) AND JOIN R34 AND TURN INTO AXWELL OLD TAXI RANK LOAD AND OFF-LOAD. RETURN TO ULUNDI
12.2	FROM ULUNDI P	0051906 - ULUNDI TO MELMOTH ILAZA TAXI RANK JOIN PRINCESS MAGOGO ROAD AND N LEFT INTO VICTORIA STREET INTO MELMOTH TAXI R/	PROCEED T	O KIND DINIZULU HIGHWAY (R66) AND JOIN R34, TURN LEFT TO IN TO ULUNDI PLAZA TAXI RANK USING THE SAME ROUTE.
12.3	FROM ULUNDI P PROCEED ALON	IG THE ROAD INTO VRYHEID AND JOIN CHURCH STREE	T INTO VRYI	O KIND DINIZULU HIGHWAY (R66). TURN LEFT INTO R34 AND HEID PLAZA TAXI RANK, OFF-LOAD AND LOAD. PROCEED TO URN TO ULUNDI PLAZA TAXI RANK USING THE SAME ROUTE.
12.4				

		transport Department: Transport Province of KwaZulu-Natal		GAZETTE LGKZNG18-2020-DEC REGION: ALL
	Application Num	nber: APP0126340		Gazette Number: LGKZNG18-2020-DEC
1) 3)	Application Num		2) 4)	Applicant Address:
3)	ID NO. 73092805		4)	P O BOX 134 MAHLABATHINI 3865
5)	Existing Licence ID NO. 67112853	e Holder: ME MPUNGOSE 395089	6)	Existing Licence Holder Address: DECEASED 2957
7)	Type of applicat	tion: DECEASED TRANSFER	8)	Operating Licence Number: LGKZN0803001177
9)	Vehicle Type: M	INIBUS	10)	1 X 14 (SEATED) + 0 (STANDING)
11)	11) Region: ZULULAND			
	12.1 2206YH21004R10051909 - ULUNDI TO DURBAN FROM ULUNDI PLAZA TAXI RANK JOIN PRINCESS MAGOGO ROAD AND JOIN R66, PROCEED LEFT ALONG R66 UNTIL JOINING DOKODWENI RAM PLAZA STRAIGHT INTO N3. PROCEED ALONG N3 UNTIL DURBAN, TURN LEFT INTO ALICE STREET AND OFF-LOAD, TURN RIGHT UMNGENI ROAD (R102) AND TURN RIGHT INTO OSBORNE TAXI RANK (DURBAN STATION) OFF-LOAD AND LOAD, PROCEED WITH STAMFORT HILL ROAD AND TURN RIGHT INTO ARGYLE STREET (M4) NORTH COAST, TURN LEFT INTO UMHLANGA RIDGE INTO NORTH OR PROCEED WITH M4 NORTH AND JOIN N2 NORTH AT BALLITO JUNCTION. RETURN TO ULUNDI PLAZA TAXI RANK USING THE SAME ROUTE.			
12.2	FROM ULUNDI P BIYELA STREET			D KIND DINIZULU HIGHWAY (R66) AND JOIN R34 AND TURN INTO XWELL OLD TAXI RANK LOAD AND OFF-LOAD. RETURN TO ULUNDI
12.3	2206YH2206Y41	0051906 - ULUNDI TO MELMOTH		
				O KIND DINIZULU HIGHWAY (R66) AND JOIN R34, TURN LEFT TO N TO ULUNDI PLAZA TAXI RANK USING THE SAME ROUTE.
12.4	2206YH22076I10	051908 - ULUNDI TO NONGOMA		
		YLAZA TAXI RANK JOIN PRINCESS MAGOGO ROAD A DFF-LOAD AND LOAD. RETURN TO ULUNDI PLAZA T		D KIND DINIZULU HIGHWAY, TURN RIGHT INTO R66 AND PROCEED THE SAME ROUTE.
12.5	2206YH2209QU1	0051910 - ULUNDI TO MANDINI		
				ROCEED UNTIL JOINING R102 AND TURN RIGHT PASSING A TAXI RANK. RETURN TO ULUNDI PLAZA TAXI RANK USING THE
12.6	2206YH11008Z10	0051912 - ULUNDI TO JOHANNESBURG		
	FROM ULUNDI PLAZA TAXI RANK JOIN PRINCESS MAGOGO ROAD AND JOIN R66 SOUTH, PROCEED AND JOIN R34 NORTH, JOIN N11 NORTH TO R23 PASSING VOLKRUST AND JOIN N3 NORTH AND TURN LEFT INTO VOSLOORUS TAXI RANK, OFFLOAD AND REJOIN N3 NORTH. JOIN M1 NORTH INTO M2 EAST TURNING INTO RISSIK STREET PROCEED AND TURN RIGHT INTO DEVILLIERS STREET AND TURN LEFT INTO WANDERERS STREET, PARK CITY TAXI RANK, OFF-LOAD AND LOAD. RETURN TO ULUNDI PLAZA TAXI RANK USING THE SAME ROUTE.			
12.7	2206YH2207EP1	0051913 - ULUNDI TO NKANDLA		
		PLAZA TAXI RANK JOIN PRINCESS MAGOGO ROAD A KANDLA TAXI RANK, OFF-LOAD AND LOAD. RETURN		UTH AND JOIN R68 NORTH. TURN LEFT INTO NKANDLA ROAD AND AZA TAXI RANK USING THE SAME ROUTE.
12.8	2206YH2206YH0	0051915 - ULUNDI TO NQUTHU VIA BABANANGO		
	FROM ULUNDI P TAXI RANK. PRO ROUTE.	PLAZA TAXI RANK JOIN PRINCESS MAGOGO ROAD A DCEED ALONG R68 TO NQUTHU TAXI RANK, OFF-LO	ND JOIN R66 SO AD AND LOAD. 1	UTH AND JOIN R68 TO BABANANGO, OFF-LOAD AT BABANANGO RETURN BACK TO ULUNDI PLAZA TAXI RANK USING THE SAME

		transport Department: Transport Province of KwaZulu-Natal		GAZETTE LGKZNG18-2020-DEC REGION: ALL
1)	Application Nur	nber: APP0126360	2)	Gazette Number: LGKZNG18-2020-DEC
3)	Applicant: SI BU ID NO. 49011104 Association: NC		4)	Applicant Address: P O BOX 1851 NONGOMA 3950
5)	Existing Licence ID NO. NOT APF	• Holder: NOT APPLICABLE LICABLE	6)	Existing Licence Holder Address: NOT APPLICABLE
7)	Type of applicat	ion: NEW OPERATING LICENCE	8)	Operating Licence Number: LGKZN0803001230
9)	Vehicle Type: M	INIBUS	10)	1 X 13 (SEATED) + 0 (STANDING)
11)	Region: ZULULA	ND		
12.1	 22076I2207XJ10050363 - NONGOMA TO EMPANGENI FROM NONGOMA TAXI RANK TURN LEFT TO THE MAIN ROAD AT THE JUNCTION TURN RIGHT ALONG R618, AND PASS ALONG BUXEDEN AND HLABISA (NO PICK AND DROP MADE), PROCEED TO MATUBATUBA, AT THE N2 JUNCTION, TURN RIGHT INTO N2 AND PROCEED TO RICHARDS BAY (DROP IS MADE, NO PICK UPS). PROCEED ALONG R34 TO EMPANGENI AND DROP OFF ONLY PASSENGERS AT 'B' RANK AND PROCEED TO 'A' RANK. OFF-LOAD, LOAD AND RETURN ALONG THE FORWARD ROUTE IN REVERSE. ALTERNATIVE ROUTE FROM NONGOMA TAXI RANK, TURN RIGHT ALONG R66 AND PASS ULUNDI (NO PICK OR DROP) AND PROCEED TO MELMOTH ALONG R66 AND DROP WILL BE MADE ONLY. PROCEED ALONG R34 TO NDUNDULU (DROP ONLY), AND PROCEED ALONG R34 TO EMPANGENI. OFFLOAD AND LOAD AT EMPANGENI 'A' RANK AND RETURN ALONG THE FORWARD ROUTE IN REVERSE. 			

		transport Department: Transport Province of KwaZulu-Natal		GAZETTE LGKZNG18-2020-DEC REGION: ALL	
1)	Application Num	iber: APP0126361	2)	Gazette Number: LGKZNG18-2020-DEC	
3)	Applicant: MA M ID NO. 84091263 Association: LAI		4)	Applicant Address: 32 TIVOLI GARDENS CHATSWORTH MOBENI HEIGHT 4092	
5)	Existing Licence ID NO. NOT APP	Holder: NOT APPLICABLE LICABLE	6)	Existing Licence Holder Address: NOT APPLICABLE	
7)	Type of applicat	ion: NEW OPERATING LICENCE	8)	Operating Licence Number: NOTAVAILABLE	
9)	Vehicle Type: M	NIBUS	10)	1 X 14 (SEATED) + 0 (STANDING)	
11)	Region: NINGIZM	/IU 2			
12.1	2202IW2202IU00	053720 - LAMONTVILLE TO MEREBANK			
	MHLONGO ROAL AND INTO PEND PENDLEBURY R SOUTH COAST F	D, LEFT INTO HULL ROAD OR RIGHT INTO KAULA ROAD, LEF LEBURY ROAD, TURN LEFT INTO LEICESTER ROAD, LEFT IN DAD, LEFT INTO SOUTH COAST ROAD, LEFT INTO GRIMSBY ROAD AND PROCEED TO AN APPROVED TAXI RANK ON SOL	T INTO NTO CRE 7 ROAD, JTH COA		
	INTO MOORE RC		TO HIMA	IX AVENUE) WEST STREET, RIGHT INTO WILLIAMS ROAD, LEFT LAYAS ROAD, OFF RAMP, RIGHT INTO HIMALAYAS ROAD, INTO ERSE	
	SOLDIERS WAY,	RIGHT INTO PINE STREET, LEFT INTO BROAD STREET, RIG	HT INTC	SMITH STREET INTO INKOSI ALBERT LUTHULI FREEWAY (M4)	
	FIELD STREET, L LUTHULI (M4), LE LAMONTVILLE.	LEFT INTO LEOPOLD STREET, LEFT INTO MARKET ROAD, IN EFT INTO HIMALAYAS ROAD, OFF-RAMP RIGHT INTO HIMAL/	ITO WILL AYA ROA	IAMS ROAD, LEFT INTO MOORE ROAD, INTO INKOSI ALBERT AD, PENDLEBURY ROAD, INTO HULL ROAD AND PROCEED TO	
12.2	2202IW2206LS00	053719 - LAMONTVILLE TO DURBAN			
	KULU STREET, G	WALA STREET, RIGHT INTO HULL ROAD, INTO PENDLEBUF	RY ROAD	IGO ROAD, TURN LEFTHULL ROAD, RIGHT KAULA ROAD, LEFT TO 9, INTO HIMALAYAS ROAD, TURN LEFT INTO THE ON-RAMP TO NG MOORE ROAD, RIGHT INTO WARWICK AVENUE AND PROCEED	
	2 SAME AS ABOVE, WARWICK AVENUE, RIGHT INTO ALICE STREET, RIGHT INTO SOLDIERS WAY AND PROCEED TO SOLDIERS WAY TAXI RANK. ALTERNATIVE (1) (M4), RIGHT INTO WEST STREET, RIGHT INTO POINT ROAD, RIGHT INTO BAYTERRACE, RIGHT INTO SHEPSTONE STREET, LEFT INTO PINE STREET, RIGHT INTO FILD STREET AND PROCEED TO SOLDIERS WAY TAXI RANK. ALONG PINE STREET, RIGHT INTO RUSSELL STREET, INTO LEOPOLD STREET, LEFT INTO MARKET ROAD, RIGHT INTO A SERVICE ROAD BEHIND ENGLISH MARKET AND PROCEED TO TOMATO HALL TAXI RANK IN WARWICK AVENUE. RESTRICTION: NO PICKING UP OF PASSENGERS ALONG WEST STREET.				
	JOIN SOUTH CO. RIGHT BEREA RU WALNUT ROAD, USING ALTERNA STREET, RIGHT	AST ROAD, OR RIGHT PENDLEBURY ROAD, LEFT TO SOUTH DAD, LEFT WARWICK AVENUE, RIGHT ALICE STREET, RIGH RIGHT INTO PINE STREET, RIGHT INTO FIELD STREET, AND TIVE ROUTE (1) ABOVE. RETURN JOURNEY. DURBAN TO LA INTO WILLIAMS ROAD, LEFT INTO MOORE ROAD, INTO INKO	H COAST T SOLDI PROCE AMONTV OSI ALBE	EITHER ACROSS TO LEICESTER ROAD, RIGHT GRIMSBY ROAD TO ROAD, LEFT M7, RIGHT SARNIA ROAD, RIGHT UMBILO ROAD, ERS WAY, TURN LEFT TO COMMERCIAL ROAD, RIGHT INTO ED TO SOLDIERS WAY TAXI RANK OR TOMATO HALL TAXI RANK ILLE TOMATO HALL TAXI RANK (WARWICK AVENUE) WEST RT LUTHULU FREEWAY (M4), LEFT INTO HIMALAYAS ROAD, OFF- AND PROCEED TO LAMONTVILLE USING ROUTE (1) OR (4) IN	
12.3	2206LS2202IW00	053721 - SOLDIER'S WAY TAXI RANK TO LAMONTVILLE.			
	(M4) FIELD STRE LUTHULI (M4) LE LAMONTVILLE U	ET, LÉFT INTO LEOPOLD STREET, LEFT INTO MARKET ROA FT INTO HIMALAYA ROAD OFF-RAMP, RIGHT INTO HIMALAY SING ROUTES (1) OR (4).	D, INTO	IT INTO SMITH STREET INTO INKOSI ALBERT LUTHULI FREEWAY WILLIAMS ROAD, LEFT INTO MOORE ROAD INTO INKOSI ALBERT , PENDLEBURY ROAD INTO HULL ROAD AND PROCEED TO	
12.4		053882 - CHARTER SERVICE ILLE TAXI RANK TO POINT WITHIN THE PROVINCE OF KZN (ONLY. N	O PICKING UP OR SETTING DOWN OF PASSENGERS EN ROUTE.	

		transport		GAZETTE		
Q		Department:		LGKZNG18-2020-DEC		
4		Transport Province of KwaZulu-Natal		REGION: ALL		
1)	Application Nur	nber: APP0126362	2)	Gazette Number: LGKZNG18-2020-DEC		
3)	Applicant: MA M ID NO. 8409126 Association: LA		4)	Applicant Address: 32 TIVOLI GARDENS CHATSWORTH MOBENI HEIGHTS 4092		
5)	Existing Licenc ID NO. NOT APP	e Holder: NOT APPLICABLE PLICABLE	6)	Existing Licence Holder Address: NOT APPLICABLE		
7)	Type of applica	tion: NEW OPERATING LICENCE	8)	Operating Licence Number: NOTAVAILABLE		
9)	Vehicle Type: N		10)	1 X 15 (SEATED) + 0 (STANDING)		
11)	Region: NINGIZ	MU 2				
12.1	2202IW2202IU00	0053720 - LAMONTVILLE TO MEREBANK				
	FROM LAMONTVILLE / GIJIMA / MATHEBULA ROAD, JOIN LUSHEZI ROAD, TURN LEFT INTO HADEBE STREET, RIGHT INTO MBHELE STREET AND JOIN MHLONGO ROAD, LEFT INTO HULL ROAD OR RIGHT INTO KAULA ROAD, LEFT INTO KULU STREET, LEFT INTO GWALA STREET, RIGHT INTO HULL RC AND INTO PENDLEBURY ROAD, TURN LEFT INTO LEICESTER ROAD, LEFT INTO CREWE ROAD, DROP OFF AND BACK TO LEICESTER ROAD, LEFT INTO PENDLEBURY ROAD, LEFT INTO SOUTH COAST ROAD, LEFT INTO GRIMSBY ROAD, LEFT INTO LEICESTER, RIGHT INTO GRIMSBY ROAD, RIGHT INTO SOUTH COAST ROAD AND PROCEED TO AN APPROVED TAXI RANK ON SOUTH COAST ROAD.					
	INTO MOORE R		NTO HIM/	CK AVENUE) WEST STREET, RIGHT INTO WILLIAMS ROAD, LEFT ALAYAS ROAD, OFF RAMP, RIGHT INTO HIMALAYAS ROAD, INTO /ERSE		
	SOLDIERS WAY	, RIGHT INTO PINE STREET, LEFT INTO BROAD STREET, RI	GHT INTO	O SMITH STREET INTO INKOSI ALBERT LUTHULI FREEWAY (M4)		
				LIAMS ROAD, LEFT INTO MOORE ROAD, INTO INKOSI ALBERT AD, PENDLEBURY ROAD, INTO HULL ROAD AND PROCEED TO		
12.2	2202IW2206LS0	0053719 - LAMONTVILLE TO DURBAN				
	KULU STREET, INKOSI ALBERT	GWALA STREET, RIGHT INTO HULL ROAD, INTO PENDLEBU	JRY ROAD	NGO ROAD, TURN LEFTHULL ROAD, RIGHT KAULA ROAD, LEFT TO D, INTO HIMALAYAS ROAD, TURN LEFT INTO THE ON-RAMP TO ING MOORE ROAD, RIGHT INTO WARWICK AVENUE AND PROCEED		
	2 SAME AS ABOVE, WARWICK AVENUE, RIGHT INTO ALICE STREET, RIGHT INTO SOLDIERS WAY AND PROCEED TO SOLDIERS WAY TAXI RANK. ALTERNATIVE (1) (M4), RIGHT INTO WEST STREET, RIGHT INTO POINT ROAD, RIGHT INTO BAYTERRACE, RIGHT INTO SHEPSTONE STREET, LEFT INTO PINE STREET, RIGHT INTO FIELD STREET AND PROCEED TO SOLDIERS WAY TAXI RANK. ALONG PINE STREET, RIGHT INTO RUSSELL STREET, LEFT INTO LEOPOLD STREET, LEFT INTO MARKET ROAD, RIGHT INTO SERVICE ROAD BEHIND ENGLISH MARKET AND PROCEED TO TOMATO HALL TAXI RANK IN WARWICK AVENUE. RESTRICTION: NO PICKING UP OF PASSENGERS ALONG WEST STREET.					
	3. SWINTON ROAD (S.J. SMITH HOSTEL) TO DURBAN FROM SWINTON ROAD RANK EITHER ACROSS TO LEICESTER ROAD, RIGHT GRIMSBY ROA JOIN SOUTH COAST ROAD, OR RIGHT PENDLEBURY ROAD, LEFT TO SOUTH COAST ROAD, LEFT M7, RIGHT SARNIA ROAD, RIGHT UMBILO ROAI RIGHT BEREA ROAD, LEFT WARWICK AVENUE, RIGHT ALICE STREET, RIGHT SOLDIERS WAY, TURN LEFT TO COMMERCIAL ROAD, RIGHT INTO WALNUT ROAD, RIGHT INTO PINE STREET, RIGHT INTO FIELD STREET, AND PROCEED TO SOLDIERS WAY TAXI RANK OR TOMATO HALL TAXI R USING ALTERNATIVE ROUTE (1) ABOVE. RETURN JOURNEY. DURBAN TO LAMONTVILLE TOMATO HALL TAXI RANK (WARWICK AVENUE) WEST STREET, RIGHT INTO WILLIAMS ROAD, LEFT INTO MOORE ROAD, INTO INKOSI ALBERT LUTHULU FREEWAY (M4), LEFT INTO HIMALAYAS ROAD, RAMP, RIGHT INTO HIMALAYAS ROAD, INTO PENDLEBURY ROAD, INTO HULL ROAD AND PROCEED TO LAMONTVILLE USING ROUTE (1) OR (4) IN REVERSE.					
12.3	2206LS2202IW0	0053721 - SOLDIER'S WAY TAXI RANK TO LAMONTVILLE.				
	FROM SOLDIERS WAY, RIGHT INTO PINE STREET, LEFT INTO BROAD STREET, RIGHT INTO SMITH STREET INTO INKOSI ALBERT LUTHULI FREEWAY (M4) FIELD STREET, LEFT INTO LEOPOLD STREET, LEFT INTO MARKET ROAD, INTO WILLIAMS ROAD, LEFT INTO MOORE ROAD INTO INKOSI ALBERT LUTHULI (M4) LEFT INTO HIMALAYA ROAD OFF-RAMP, RIGHT INTO HIMALAYA ROAD, PENDLEBURY ROAD INTO HULL ROAD AND PROCEED TO LAMONTVILLE USING ROUTES (1) OR (4).					
12.4		2206LS2206LS00053882 - CHARTER SERVICE FROM LAMONTVILLE TAXI RANK TO POINT WITHIN THE PROVINCE OF KZN ONLY. NO PICKING UP OR SETTING DOWN OF PASSENGERS EN ROUTE.				

		transport Department: Transport Province of KwaZulu-Natal		GAZETTE LGKZNG18-2020-DEC REGION: ALL
1)	Application Nun	nber: APP0126365	2)	Gazette Number: LGKZNG18-2020-DEC
3)	Applicant: SL G ID NO. 54090154 Association: UN		4)	Applicant Address: 2080 BRA MBATHA ROAD KWAMAKHUTHA T/SHIP AMANZIMTOTI 4126
5)	Existing Licence ID NO. NOT APF	e Holder: NOT APPLICABLE PLICABLE	6)	Existing Licence Holder Address: NOT APPLICABLE
7)	Type of applicat	tion: NEW OPERATING LICENCE	8)	Operating Licence Number: LGKZN1103000289
9)	Vehicle Type: M	INIBUS	10)	1 X 15 (SEATED) + 0 (STANDING)
11)	Region: NINGIZ	MU 1		
	PROCEED NOR TURN LEFT P724 AND DROP, TUF NORTHBOUND F AND PICK AND I ISIPINGO TAXI F TURN LEFT OLD RIGHT WARWIC	THBOUND PICK AND DROP, EITHER TURN LEFT ON P97 OR 8 PICK AND DROP, TURN AROUND AT AFRICA CHURCH PIC 1N RIGHT R102, TURN AROUND AT UMGABABA STATION PI PICK AND DROP, TURN LEFT P578 PICK AND DROP, TURN F PROP, BECOMING PROSPECTON ROAD, TURN LEFT OLD M 3ANK ON ALEXANDRA AVENUE, TURN LEFT OLD MAIN ROA MAIN ROAD, TURN RIGHT R102, TURN LEFT TO N2, TURN	turn Le X and D CK and E Right N2 Iain Roa D, Turn Left M4/ iht Into	, TURN LEFT ADAMS ROAD, TURN RIGHT R102/ KINGSWAY ROAD D, TURN RIGHT ALEXANDRA AVENUE, TURN AROUND AT THE AROUND AT THE ISIPINGO TAXI RANK ON ALEXANDRA AVENUE, ALBERT LUTHULI HIGHWAY, TURN LEFT MOORE ROAD, TURN BROAD STREET, RIGHT INTO SMITH STREET, TURN RIGHT INTO
12.2	FROM TAXI RAN	00054806 - UMGABABA TO ISIPINGO. IK AT UMGABABA RAILWAY STATION, TURN RIGHT R102, P IN RIGHT N2, TURN LEFT ADAMS ROAD, TURN RIGHT R102		ON R102 NORTHBOUND PICK AND DROP, TURN LEFT P578 PICK VAY ROAD NORTHBOUND PICK AND DROP, TURN RIGHT
		ENUE TO ISIPINGO C RANK AND RETURN BACK ON THE SA		
	OR.			
	KINGSBURGH C AND DROP, PAS	ENTRE PICK AND DROP, PROCEED ON R102 NORTHBOUN	D, PASS N SPECTO	FURN RIGHT ARAUCARIA ROAD PICK AND DROP, TURN AROUND AT WARNER BEACH PICK AND DROP, PASS DOONSIDE STATION PICK N ROAD PICK AND DROP, TURN LEFT OLD MAIN ROAD, TURN RIGHT
12.3	2209WC2209WC	00054805 - ISIPINGO TO UMKOMAAS		
	PROSPECTON F ROAD BECOMIN LEFT INTO UMG SOUTHBOUND,T ON D1062 OR TU STATION PICK A MOODIE STREE	IOAD, ON PROSPECTON EITHER TURN RIGHT N2, LEFT AD IG KINGSWAY ROAD/ R102, PICK AND DROP AT AMAZIMTO' ABABA RAILWAY STATION, PICK AND DROP, RETURN BAC I'URN RIGHT P578 PICK AND DROP. TURN LEFT P197 PICK JRN RIGHT P97 PICK AND DROP ALONG BOTH ROADS AND IND DROP, TURN RIGHT A83303, TURN RIGHT A83307, TUR	AMS ROA TI RAILWA K TO R10 AND DRO D TURN RI N LEFT A	NGHT CHURCH LANE, TURN LEFT OLD MAIN ROAD, TURN RIGHT TO AD, RIGHT KINGSWAY ROAD, OR PROCEED ALONG PROSPECTON AY STATION, PROCEED ALONG R102 AND DROP AT WINKELSPRUIT, 2, PROCEED ALONG R102, PROCEED ALONG R102 P, TURN RIGHT P728, PICK AND DROP ON P197 EITHER TURN LEFT GHT R102, PROCEED ALONG R102 PASS IIFRACOMBE RAILWAY 8327, TURN AROUND ON A83272, TURN RIGHT R102, TURN LEFT RN RIGHT BISSET STREET, TURN PATTERSON STREET AND RANK

		transport Department: Transport Province of KwaZulu-Natal		GAZETTE LGKZNG18-2020-DEC REGION: ALL	
1)	Application Nur	nber: APP0126368	2)	Gazette Number: LGKZNG18-2020-DEC	
3)	Applicant: Z` NT ID NO. 50122254 Association: MA		4)	Applicant Address: UNIT 36 BLOCK Y GLEBELANDS 4680 SOUTH COAST ROAD 4066	
5)	Existing Licence ID NO. NOT APP	e Holder: NOT APPLICABLE PLICABLE	6)	Existing Licence Holder Address: NOT APPLICABLE	
7)	Type of applicat	tion: NEW OPERATING LICENCE	8)	Operating Licence Number: NOTAVAILABLE	
9)	Vehicle Type: M	IINIBUS	10)	1 X 12 (SEATED) + 0 (STANDING)	
11)	Region: NINGIZ	MU 2			
12.1	 2206LS2206LS00053426 - GLEBELANDS TO DURBAN FROM GLEBELANDS TAXI RANK ON SOUTH COAST, ALONG SOUTH COAST ROAD TO TEHUIS (UMLAZI LODGE)AND RETURN TURNING LEFT INTO SOUTH COAST ROAD, ALONG SOUTH COAST ROAD INTO EDWIN SWALES VC DRIVE, INTO SARNIA ROADINTO UMBILO ROAD, INTO GALE STREET, INTO MOORE ROAD, INTO WARWICK AVENUE RIGHT INTO ALICE STREET AND RIGHT INTO SOLDIERS WAY, RIGHT INTO PINE STREET, RIGHT INTO RUSSELL STREET LEFT INTO LEOPOLD STREET, RIGHT INTO WARWICK AVENUE, RIGHT INTO ALICE STREET, RIGHT INTO MARKET ROAD AND PROCEED TO RANK NO.99 ON MARKET(DURBAN). 1.2.RETURN DURBAN TO GLEBELANDS TAXI RANKFROM RANK NO.99 ON MARKET ROAD, ALONG MARKET ROAD, INTO WILLIAMS / SYDNEY ROAD INTO UMBILO ROAD, INTO SARNIA ROAD, INTO EDWIN SWALES VC DRIVE, RIGHT INTO SOUTH COAST ROAD, INTO THE M30, PROCEED TURNING RIGHT INTO TEHUIS (UMLAZI LODGE) TO DROP OFF PASSENGERS AND RETURN PROCEEDING STRAIGHT INTO OLD SOUTH COAST ROAD AND PROCEED TO GLEBELANDS TAXI RANK ALTERNATIVELYMARKET ROAD, INTO SOUTH HOAST ROAD, INTO MARK ALTERNATIVELYMARKET ROAD, INTO SOUTH COAST ROAD AND PROCEED TO CLEBELANDS TAXI RANK ALTERNATIVELYMARKET ROAD, INTO SOUTH COAST ROAD AND PROCEED TO CLEBELANDS TAXI RANK ALTERNATIVELYMARKET ROAD, INTO SOUTH COAST ROAD AND PROCEED TO CLEBELANDS TAXI RANK ALTERNATIVELYMARKET ROAD, INTO SOUTH COAST ROAD AND PROCEED TO CLEBELANDS TAXI RANK ALTERNATIVELYMARKET ROAD, INTO SOUTH COAST ROAD AND PROCEED TO CLEBELANDS TAXI RANK ALTERNATIVELYMARKET ROAD, INTO SOUTH COAST ROAD AND PROCEED TO CLEBELANDS TAXI RANK ALTERNATIVELYMARKET ROAD, INTO SOUTH COAST ROAD AND PROCEED TO CLEBELANDS TAXI RANK ALTERNATIVELYMARKET ROAD, INTO SOUTH COAST ROAD AND PROCEED TO CLEBELANDS TAXI RANK ALTERNATIVELYMARKET ROAD, INTO SOUTH COAST ROAD AND PROCEED TO CLEBELANDS TAXI RANK ALTERNATIVELYMARKET ROAD, INTO SOUTH COAST ROAD AND PROCEED TO CLEBELANDS TAXI RANK ALTERNATIVELYMARKET ROAD, INTO SOUTH COAST ROAD AND PROCEED TO CLEBELANDS TAXI RANK ALTERNATIVELYMARKET ROAD, INTO SOUTH COAST ROAD AND PROCEED AS				
12.2	2206LS2206LS00053427 - SOUTH COAST ROAD TO JACOBS FROM: GLEBELANDS TAXI RANK ALONG SOUTH COAST ROAD TO TEHUIS (UMLAZI LODGE)AND RETURN TURNING LEFT INTO SOUTH COAST ROAD,RIGHT INTO HIMALAYAS ROAD,RIGHT INTO DURANTA ROAD,LEFT INTO LANSDOWNE ROAD,RIGHT INTO LERWICK ROAD, INTO CHAMBERLAIN ROAD JACOBS AND TURN AROUND AT MANCHESTER ROAD INTERSECTION AND RETURN TO GLEBELANDS TAXI RANK.				
12.3	2206LS2206LS00053428 - GLEBELANDS (SOUTH COAST) TO MOBENI FROM GLEBELANDS TAXI RANK ON SOUTH COAST ROAD TO MOBENI FROM GLEBELANDS TAXI RANK, ALONG SOUTH COAST ROAD, TO TEHUIS (UMLAZI LODGE) AND RETURN TURNING LEFT INTO SOUTH COAST ROAD AND ALONG SOUTH COAST ROAD AND PROCEED TURNING AROUND AT SOUTH COAST ROAD AND GRIMSBY ROAD(MOBENI) INTERSECTION AND RETURN TO GLEBELANDS TAXI RANK.				

2		transport Department: Transport Province of KwaZulu-Natal		GAZETTE LGKZNG18-2020-DEC REGION: ALL	
1)	Application Nur	nber: APP0126370	2)	Gazette Number: LGKZNG18-2020-DEC	
3)	Applicant: MB N ID NO. 7012095 Association: MA		4)	Applicant Address: E 876 UMLAZI UMLAZI DURBAN KWA-ZULU NATAL 4066	
5)	Existing Licence ID NO. NOT APP	e Holder: NOT APPLICABLE PLICABLE	6)	Existing Licence Holder Address: NOT APPLICABLE	
7)	Type of applicat	ion: NEW OPERATING LICENCE	8)	Operating Licence Number: NOTAVAILABLE	
9)	Vehicle Type: M		10)	1 X 15 (SEATED) + 0 (STANDING)	
11)	Region: NINGIZ	MU 2			
12.1	 2206LS2206LS00053426 - GLEBELANDS TO DURBAN FROM GLEBELANDS TAXI RANK ON SOUTH COAST, ALONG SOUTH COAST ROAD TO TEHUIS (UMLAZI LODGE)AND RETURN TURNING LEFT INTO SOUTH COAST ROAD, ALONG SOUTH COAST ROAD INTO EDWIN SWALES VC DRIVE, INTO SARNIA ROADINTO UMBILO ROAD, INTO GALE STREET, INTO MOORE ROAD, INTO WARWICK AVENUE RIGHT INTO ALICE STREET AND RIGHT INTO SOLDIERS WAY, RIGHT INTO PINE STREET, RIGHT INTO RUSSELL STREET LEFT INTO LEOPOLD STREET, RIGHT INTO WARWICK AVENUE, RIGHT INTO ALICE STREET, RIGHT INTO MARKET ROAD AND PROCEED TO RANK NO.99 ON MARKET(DURBAN). 1.2.RETURN DURBAN TO GLEBELANDS TAXI RANKFROM RANK NO.99 ON MARKET ROAD, ALONG MARKET ROAD, INTO WILLIAMS / SYDNEY ROAD INTO UMBILO ROAD, INTO SARNIA ROAD, INTO EDWIN SWALES VC DRIVE, RIGHT INTO SOUTH COAST ROAD, INTO THE M30, PROCEED TURNING RIGHT INTO TEHUIS (UMLAZI LODGE) TO DROP OFF PASSENGERS AND RETURN PROCEEDING STRAIGHT INTO OLD SOUTH COAST ROAD AND PROCEED TO GLEBELANDS TAXI RANK.ALTERNATIVELYMARKET ROAD, INTO SOURTHEN FREEWAY, INTO M30 OFF-RAMP AND PROCEED AS PER 1-2 ABOVE. 				
12.2	2206LS2206LS00053427 - SOUTH COAST ROAD TO JACOBS FROM: GLEBELANDS TAXI RANK ALONG SOUTH COAST ROAD TO TEHUIS (UMLAZI LODGE)AND RETURN TURNING LEFT INTO SOUTH COAST ROAD, RIGHT INTO HIMALAYAS ROAD, RIGHT INTO DURANTA ROAD,LEFT INTO LANSDOWNE ROAD, RIGHT INTO LERWICK ROAD, INTO CHAMBERLAIN ROAD JACOBS AND TURN AROUND AT MANCHESTER ROAD INTERSECTION AND RETURN TO GLEBELANDS TAXI RANK.				
12.3	FROM GLEBELA (UMLAZI LODGE		AND ALO	LANDS TAXI RANK,ALONG SOUTH COAST ROAD,TO TEHUIS NG SOUTH COAST ROAD AND PROCEED TURNING AROUND AT 'O GLEBELANDS TAXI RANK.	

		transport Department: Transport Province of KwaZulu-Natal		GAZETTE LGKZNG18-2020-DEC REGION: ALL
1)	Application Nur	nber: APP0126371	2)	Gazette Number: LGKZNG18-2020-DEC
3)	Applicant: VS M ID NO. 6902215	ITHETHWA	4)	Applicant Address: 25 NDLOVU STREET KLAARWATER 3609
5)	Existing Licenc ID NO. NOT APP	e Holder: NOT APPLICABLE PLICABLE	6)	Existing Licence Holder Address: NOT APPLICABLE
7) 9)	Type of application Vehicle Type: N	tion: NEW OPERATING LICENCE	8) 10)	Operating Licence Number: NOTAVAILABLE 1 X 13 (SEATED) + 0 (STANDING)
11)	Region: DURBA	N WEST		
12.1	2206R621004R0	0048150 - ST WENDOLINS TO DURBAN		
				OND ROAD) TURN RIGHT INTO N3 TURN LEFT INTO OLD DUCHT SLISH MARKET, RIGHT INTO WARWICK AVENUE RANK NO.107 AND
	TURN LEFT INTO STREET, TURN	O OLD DUTCH ROAD, JOINING ALICE STREET TURN RIGHT	INTO SO SERVICI	R, TURN LEFT INTO M1 (RICHMOND ROAD) TURN RIGHT INTO N3 LDIERS WAY, RIGHT INTO PINE STREET, TURN RIGHT INTO RUSSEL E ROAD TO ENGLISH MARKET, RIGHT INTO WARWICK AVENUE
	RIGHT INTO N3,		D, RIGHT	TO LUGANDA, TURN LEFT INTO INTAKE ROAD, TURN LEFT M1 TURN SERVICE ROAD BEHIND ENGLISH MARKET, TURN LEFT INTO I WENDOLINS TAXI RANK.
	SAVANNA DRIV	E, TURN RIGHT INTO M1, TURN LEFT INTO HANS DETTMAN TO STAPLETON ROAD, TURN RIGHT M13, TURN LEFT INTO BEHIND ENGLISH MARKET, RIGHT INTO WARWICK AVENUI	HIGHWA N3, TURI	TO LUGANDA TURN RIGHT INTO THORNTREE AVENUE JOINING Y (M34) INTO LIMPUS ROAD, LEFT INTO (M5) UNDERWOOD ROAD, N LEFT INTO OLD DUTCH ROAD, RIGHT MARKET ROAD, RIGHT ANK NO.107 AND BACK TO WELBEDATCH WEST AND ST
12.2	2206R621004R0	0048151 - ST WENDOLINS - DURBAN VIA JACOBS		
	TURN RIGHT IN QUALITY STREE STREET, TURN	TO M1 (HIGGINSON HIGHWAY), TURN LEFT INTO SOUTH CC TT, TURN LEFT INTO BALFOUR ROAD INTO JACOBS ROAD, T RIGHT INTO WARWICK AVENUE TAXI RANK NO.107 WARWI	DAST RO	IRN RIGHT INTO THORNTREE AVENUE JOINING SAVANNA DRIVE, AD (R102) TURN LEFT INTO BARRIER LANE, TURN LEFT INTO GHT INTO M4 PROCEED TO DURBAN, TURN LEFT INTO SMITH UE AND RETURN TO ST WENDOLINS TAXI RANK.
12.3	2206R62206RK0	0051171 - ST WENDOLINS TO PINETOWN		
	HOSPITAL ROAI LEFT INTO M1 (I RIGHT INTO ALE), LEFT INTO MARIANHILL HOSPITAL TAXI RANK AND BACK RICHMOND ROAD) TURN LEFT INTO WESTMEAD ROAD, TUF	INTO HO	ROAD) TURN LEFT INTO ABBOT FRANCIS ROAD, TURN RIGHT INTO ISPITAL ROAD, TURN LEFT INTO ABBOT FRANCIS ROAD, TURN I INTO CIERCUIT ROAD, TURN RIGHT INTO CLARK ROAD, TURN G OLD MAIN ROAD, TURN RIGHT INTO ANDERSON ROAD STRAIGHT
	ROAD), TURN LI HOSPITAL ROAI INTO CIRCUIT F	EFT INTO ABBOT FRANCIS ROAD, TURN RIGHT INTO HOSPI), TURN LEFT INTO ABBOT FRANCIS ROAD, TURN LEFT INT OAD, TURN RIGHT INTO CLARK ROAD, TURN RIGHT INTO A RN RIGHT INTO ANDERSON ROAD STRAIGHT INTO ANDERS	TAL RÓA O M1 (RI LEXAND	URN RIGHT INTO INTAKE ROAD, TURN LEFT INTO M1 (RICHMOND D, LEFT INTO MARIANHILL HOSPITAL TAXI RANK AND BACK INTO CHMOND ROAD) TURN LEFT INTO WESTMEAD ROAD, TURN RIGHT ER ROAD, TURN LEFT INTO M1 (RICHMOND ROAD) BECOMING OLD I RANK AND BACK TO KLAARWATER TAXI RANK AND ST
	INTO M1 (RICHN RANK AND BAC WESTMEAD RO (RICHMOND RO	IOND ROAD), TURN LEFT INTO ABBOT FRANCIS ROAD, TUF K INTO HOSPITAL ROAD, TURN LEFT INTO ABBOT FRANCIS AD, TURN RIGHT INTO CIRCUIT ROAD, TURN RIGHT INTO C	RN RIGHT ROAD, 1 LARK RC RSON RO	ROAD TO LUGANDA, TURN LEFT INTO INTAKE ROAD, TURN LEFT INTO HOSPITAL ROAD, LEFT INTO MARIANHILL HOSPITAL TAXI TURN LEFT INTO M1 (RICHMOND ROAD) TURN LEFT INTO NAD, TURN RIGHT INTO ALEXANDER ROAD, TURN LEFT INTO M1 AD STRAIGHT INTO ANDERSON TAXI RANK AND BACK INTO
	TURN LEFT INTO HOSPITAL TAXI INTO WESTMEA M1 (RICHMOND	D M1 (RICHMOND ROAD) TURN LEFT INTO ABBOT FRANCIS RANK AND BACK INTO HOSPITAL ROAD, TURN LEFT INTO / D ROAD, TURN RIGHT INTO CIRCUIT ROAD, TURN RIGHT IN ROAD) BECOMING OLD MAIN ROAD.	ROAD, T ABBOT F	RN RIGHT TO THORNTREE AVENUE JOINING SAVANNA DRIVE, URN RIGHT INTO HOSPITAL ROAD, LEFT INTO MARIANHILL RANCIS ROAD, TURN LEFT INTO M1 (RICHMOND ROAD) TURN LEFT RK ROAD, TURN RIGHT INTO ALEXANDER ROAD, TURN LEFT INTO
12.4	2206R62209WC0	00048152 - ST WENDOLINS TO ISIPINGO		
	TURN RIGHT IN OLD MAIN ROAD	TO M1 (HIGGINSON HIGHWAY), TURN LEFT INTO SOUTH CC) (M35), RIGHT ALEXANDER AVENUE INTO TAXI RANK AND	DAST RO	RN RIGHT INTO THORNTREE AVENUE JOINING SAVANNA DRIVE, AD (R102) TURN LEFT INTO PRINCE MCWAYIZENI DRIVE, LEFT INTO WELBEDATCH WEST AND ST WENDOLINS TAXI RANK.
12.5	FROM ST WENE TO KLAARWATE ONLY AND THE ALTERNATIVE F FROM ST WENE	R ROAD (NO PICK UP OF PASSENGERS), AND RIGHT TO SH N TURN RIGHT TO RANK NO 109 OPPOSITE RK KHAN HOSP IOUTE IOLINS TAXI RANK, LEFT TO M1, PICK UP PASSENGERS, LE	HALLORO ITAL AND	TO HANS DETMAN HIGHWAY (M34), PICK UP PASSENGERS, RIGHT DSS ROAD, LEFT TO RK KHAN CIRCLE, SET DOWN PASSSENGERS D RETURN ON THE SAME ROUTE TO ST WENDOLINS TAXI RANK K KHAN CIRCLE, ONLY SETTING DOWN OF PASSENGERS, RIGHT TO
	HANK 109 NEXT	TO RK KHAN HOSPITAL AND RETURN ON THE SAME ROUT	E 10 ST	WENDULINS TAXI HANK.

	transport Department: Transport Province of KwaZu	lu-Natal	GAZETTE LGKZNG18-2020-DEC REGION: ALL		
1)	Application Number: APP0126372	2)	Gazette Number: LGKZNG18-2020-DEC		
3)	Applicant: MB NDABA ID NO. 7012095560080 Association: MASAKHOKUHLE TAXI OW	4) NERS ASSOCIATION	Applicant Address: E 876 UMLAZI UMLAZI DURBAN KWA-ZULU NATAL 4066		
5)	5) Existing Licence Holder: NOT APPLICABLE ID NO. NOT APPLICABLE		Existing Licence Holder Address: NOT APPLICABLE		
7)	Type of application: NEW OPERATING LI	CENCE 8)	Operating Licence Number: NOTAVAILABLE		
9)	Vehicle Type: MINIBUS	10)	1 X 13 (SEATED) + 0 (STANDING)		
11)	Region: NINGIZMU 2				
12.1	 2206LS2206LS00053426 - GLEBELANDS TO DURBAN FROM GLEBELANDS TAXI RANK ON SOUTH COAST, ALONG SOUTH COAST ROAD TO TEHUIS (UMLAZI LODGE) AND RETURN TURNING LEFT INTO SOUTH COAST ROAD, ALONG SOUTH COAST ROAD INTO EDWIN SWALES VC DRIVE, INTO SARNIA ROADINTO UMBILO ROAD, INTO GALE STREET, INTO MOORE ROAD, INTO WARWICK AVENUE RIGHT INTO ALICE STREET AND RIGHT INTO SOLDIERS WAY, RIGHT INTO PINE STREET, RIGHT INTO RUSSELL STREET LEFT INTO LEOPOLD STREET, RIGHT INTO ALICE STREET AND RIGHT INTO ALICE STREET, RIGHT INTO PINE STREET, RIGHT INTO RUSSELL STREET LEFT INTO LEOPOLD STREET, RIGHT INTO WARWICK AVENUE, RIGHT INTO ALICE STREET, RIGHT INTO MARKET ROAD AND PROCEED TO RANK NO.99 ON MARKET (DURBAN). 1.2.RETURN DURBAN TO GLEBELANDS TAXI RANKFROM RANK NO.99 ON MARKET ROAD, ALONG MARKET ROAD, INTO WILLIAMS / SYDNEY ROAD INTO UMBILO ROAD, INTO SARNIA ROAD, INTO EDWIN SWALES VC DRIVE, RIGHT INTO SOUTH COAST ROAD, INTO THE M30, PROCEED TURNING RIGHT INTO TEHUIS (UMLAZI LODGE) TO DROP OFF PASSENGERS AND RETURN PROCEEDING STRAIGHT INTO OLD SOUTH COAST ROAD AND PROCEED TO GLEBELANDS TAXI RANK ALTERNATIVELYMARKET ROAD, INTO SOURTHEN FREEWAY, INTO M30 OFF-RAMP AND PROCEED TO SERVE. 				
12.2	2 2206LS2206LS00053427 - SOUTH COAST ROAD TO JACOBS FROM: GLEBELANDS TAXI RANK ALONG SOUTH COAST ROAD TO TEHUIS (UMLAZI LODGE)AND RETURN TURNING LEFT INTO SOUTH COAST ROAD,RIGHT INTO HIMALAYAS ROAD,RIGHT INTO DURANTA ROAD,LEFT INTO LANSDOWNE ROAD,RIGHT INTO LERWICK ROAD, INTO CHAMBERLAIN ROAD JACOBS AND TURN AROUND AT MANCHESTER ROAD INTERSECTION AND RETURN TO GLEBELANDS TAXI RANK.				
12.3					

		ransport epartment: ansport rovince of KwaZulu-Natal		GAZETTE LGKZNG18-2020-DEC REGION: ALL	
1)	Application Numbe	r: APP0126374	2)	Gazette Number: LGKZNG18-2020-DEC	
3)	Applicant: MB NDA ID NO. 70120955600 Association: MASA		4)	Applicant Address: E 876 UMLAZI UMLAZI DURBAN KWA-ZULU NATAL 4066	
5)) Existing Licence Holder: NOT APPLICABLE ID NO. NOT APPLICABLE		6)	Existing Licence Holder Address: NOT APPLICABLE	
7)	Type of application	NEW OPERATING LICENCE	8)	Operating Licence Number: NOTAVAILABLE	
9)	Vehicle Type: MINIE	BUS	10)	1 X 15 (SEATED) + 0 (STANDING)	
11)	Region: NINGIZMU	2			
12.1	 1 2206LS2206LS00053426 - GLEBELANDS TO DURBAN FROM GLEBELANDS TAXI RANK ON SOUTH COAST, ALONG SOUTH COAST ROAD TO TEHUIS (UMLAZI LODGE)AND RETURN TURNING LEFT INTO SOUTH COAST ROAD, ALONG SOUTH COAST ROAD INTO EDWIN SWALES VC DRIVE, INTO SARNIA ROADINTO UMBILO ROAD, INTO GALE STREET, INTO MOORE ROAD, INTO WARWICK AVENUE RIGHT INTO ALICE STREET AND RIGHT INTO SOLDIERS WAY, RIGHT INTO PINE STREET, RIGHT INTO RUSSELL STREET LEFT INTO LEOPOLD STREET, RIGHT INTO ALICE STREET AND RIGHT INTO ALICE STREET, RIGHT INTO MARKET ROAD AND PROCEED TO RANK NO.99 ON MARKET (DURBAN). 1.2.RETURN DURBAN TO GLEBELANDS TAXI RANKFROM RANK NO.99 ON MARKET ROAD, ALONG MARKET ROAD, INTO WILLIAMS / SYDNEY ROAD INTO UMBILO ROAD, INTO SARNIA ROAD, INTO EDWIN SWALES VC DRIVE, RIGHT INTO SOUTH COAST ROAD, INTO THE M30, PROCEED TURNING RIGHT INTO TEHUIS (UMLAZI LODGE) TO DROP OFF PASSENGERS AND RETURN PROCEEDING STRAIGHT INTO OLD SOUTH COAST ROAD AND PROCEED TO GLEBELANDS TAXI RANK.ALTERNATIVELYMARKET ROAD,INTO SOURTHEN FREEWAY,INTO M30 OFF-RAMP AND PROCEED AS PER 1-2 ABOVE. 				
12.2	2206LS2206LS00053427 - SOUTH COAST ROAD TO JACOBS FROM: GLEBELANDS TAXI RANK ALONG SOUTH COAST ROAD TO TEHUIS (UMLAZI LODGE)AND RETURN TURNING LEFT INTO SOUTH COAST ROAD,RIGHT INTO HIMALAYAS ROAD,RIGHT INTO DURANTA ROAD,LEFT INTO LANSDOWNE ROAD,RIGHT INTO LERWICK ROAD, INTO CHAMBERLAIN ROAD JACOBS AND TURN AROUND AT MANCHESTER ROAD INTERSECTION AND RETURN TO GLEBELANDS TAXI RANK.				
12.3	2206LS2206LS00053428 - GLEBELANDS (SOUTH COAST) TO MOBENI FROM GLEBELANDS TAXI RANK ON SOUTH COAST ROAD TO MOBENI FROM GLEBELANDS TAXI RANK, ALONG SOUTH COAST ROAD, TO TEHUIS (UMLAZI LODGE) AND RETURN TURNING LEFT INTO SOUTH COAST ROAD AND ALONG SOUTH COAST ROAD AND PROCEED TURNING AROUND AT SOUTH COAST ROAD AND GRIMSBY ROAD(MOBENI) INTERSECTION AND RETURN TO GLEBELANDS TAXI RANK.				

	transpo Department: Transport Province of K			GAZETTE LGKZNG18-2020-DEC REGION: ALL	
1)	Application Number: APP0126375		2)	Gazette Number: LGKZNG18-2020-DEC	
3)	Applicant: MB NDABA ID NO. 7012095560080 Association: MASAKHOKUHLE TA		4)	Applicant Address: E 876 UMLAZI UMLAZI DURBAN KWA-ZULU NATAL 4066	
5)	5) Existing Licence Holder: NOT APPLICABLE ID NO. NOT APPLICABLE		6)	Existing Licence Holder Address: NOT APPLICABLE	
7)	Type of application: NEW OPERAT	ING LICENCE	8)	Operating Licence Number: NOTAVAILABLE	
9)	Vehicle Type: MINIBUS		10)	1 X 15 (SEATED) + 0 (STANDING)	
11)	Region: NINGIZMU 2				
12.1	 .1 2206LS2206LS00053426 - GLEBELANDS TO DURBAN FROM GLEBELANDS TAXI RANK ON SOUTH COAST, ALONG SOUTH COAST ROAD TO TEHUIS (UMLAZI LODGE)AND RETURN TURNING LEFT INTO SOUTH COAST ROAD,ALONG SOUTH COAST ROAD INTO EDWIN SWALES VC DRIVE,INTO SARNIA ROADINTO UMBILO ROAD,INTO GALE STREET,INTO MOORE ROAD,INTO WARWICK AVENUE RIGHT INTO ALICE STREET AND RIGHT INTO SOLDIERS WAY,RIGHT INTO PINE STREET,RIGHT INTO RUSSELL STREET LEFT INTO LEOPOLD STREET,RIGHT INTO ALICE STREET AND RIGHT INTO ALICE STREET,RIGHT INTO MARKET ROAD AND PROCEED TO RANK N0.99 ON MARKET(DURBAN). 1.2.RETURN DURBAN TO GLEBELANDS TAXI RANKFROM RANK N0.99 ON MARKET ROAD,ALONG MARKET ROAD,INTO WILLIAMS / SYDNEY ROAD INTO UMBILO ROAD,INTO SARNIA ROAD,INTO EDWIN SWALES VC DRIVE,RIGHT INTO SOUTH COAST ROAD,INTO THE M30,PROCEED TURNING RIGHT INTO TEHUIS (UMLAZI LODGE) TO DROP OFF PASSENGERS AND RETURN PROCEEDING STRAIGHT INTO OLD SOUTH COAST ROAD AND PROCEED TO GLEBELANDS TAXI RANK.ALTERNATIVELYMARKET ROAD,INTO SOURTHEN FREEWAY,INTO M30 OFF-RAMP AND PROCEED TO SER 1-2 ABOVE. 				
12.2	2206LS2206LS00053427 - SOUTH COAST ROAD TO JACOBS FROM: GLEBELANDS TAXI RANK ALONG SOUTH COAST ROAD TO TEHUIS (UMLAZI LODGE)AND RETURN TURNING LEFT INTO SOUTH COAST ROAD,RIGHT INTO HIMALAYAS ROAD,RIGHT INTO DURANTA ROAD,LEFT INTO LANSDOWNE ROAD,RIGHT INTO LERWICK ROAD, INTO CHAMBERLAIN ROAD JACOBS AND TURN AROUND AT MANCHESTER ROAD INTERSECTION AND RETURN TO GLEBELANDS TAXI RANK.				
12.3	2206LS2206LS00053428 - GLEBELANDS (SOUTH COAST) TO MOBENI FROM GLEBELANDS TAXI RANK ON SOUTH COAST ROAD TO MOBENI FROM GLEBELANDS TAXI RANK,ALONG SOUTH COAST ROAD,TO TEHUIS (UMLAZI LODGE) AND RETURN TURNING LEFT INTO SOUTH COAST ROAD AND ALONG SOUTH COAST ROAD AND PROCEED TURNING AROUND AT SOUTH COAST ROAD AND GRIMSBY ROAD(MOBENI) INTERSECTION AND RETURN TO GLEBELANDS TAXI RANK.				

	Depa Trans	artment: sport ince of KwaZulu-Natal		GAZETTE LGKZNG18-2020-DEC REGION: ALL	
1)	Application Number: A	PP0126377	2)	Gazette Number: LGKZNG18-2020-DEC	
3)	Applicant: MB NDABA ID NO. 7012095560080 Association: MASAKHC	DKUHLE TAXI OWNERS ASSOCIATION	4)	Applicant Address: E 876 UMLAZI UMLAZI DURBAN KWA-ZULU NATAL 4066	
5)) Existing Licence Holder: NOT APPLICABLE ID NO. NOT APPLICABLE		6)	Existing Licence Holder Address: NOT APPLICABLE	
7)	Type of application: NE	W OPERATING LICENCE	8)	Operating Licence Number: NOTAVAILABLE	
9)	Vehicle Type: MINIBUS		10)	1 X 15 (SEATED) + 0 (STANDING)	
11)	Region: NINGIZMU 2				
12.1	 1 2206LS2206LS00053426 - GLEBELANDS TO DURBAN FROM GLEBELANDS TAXI RANK ON SOUTH COAST, ALONG SOUTH COAST ROAD TO TEHUIS (UMLAZI LODGE)AND RETURN TURNING LEFT INTO SOUTH COAST ROAD, ALONG SOUTH COAST ROAD INTO EDWIN SWALES VC DRIVE, INTO SARNIA ROADINTO UMBILO ROAD, INTO GALE STREET, INTO MOORE ROAD, INTO WARWICK AVENUE RIGHT INTO ALICE STREET AND RIGHT INTO SOLDIERS WAY, RIGHT INTO PINE STREET, RIGHT INTO RUSSELL STREET LEFT INTO LEOPOLD STREET, RIGHT INTO ALICE STREET AND RIGHT INTO ALICE STREET, RIGHT INTO MARKET ROAD AND PROCEED TO RANK NO.99 ON MARKET (DURBAN). 1.2.RETURN DURBAN TO GLEBELANDS TAXI RANKFROM RANK NO.99 ON MARKET ROAD, ALONG MARKET ROAD, INTO WILLIAMS / SYDNEY ROAD INTO UMBILO ROAD, INTO SARNIA ROAD, INTO EDWIN SWALES VC DRIVE, RIGHT INTO SOUTH COAST ROAD, INTO THE M30, PROCEED TURNING RIGHT INTO TEHUIS (UMLAZI LODGE) TO DROP OFF PASSENGERS AND RETURN PROCEEDING STRAIGHT INTO OLD SOUTH COAST ROAD AND PROCEED TO GLEBELANDS TAXI RANK.ALTERNATIVELYMARKET ROAD,INTO SOURTHEN FREEWAY,INTO M30 OFF-RAMP AND PROCEED AS PER 1-2 ABOVE. 				
12.2	2206LS2206LS00053427 - SOUTH COAST ROAD TO JACOBS FROM: GLEBELANDS TAXI RANK ALONG SOUTH COAST ROAD TO TEHUIS (UMLAZI LODGE)AND RETURN TURNING LEFT INTO SOUTH COAST ROAD,RIGHT INTO HIMALAYAS ROAD,RIGHT INTO DURANTA ROAD,LEFT INTO LANSDOWNE ROAD,RIGHT INTO LERWICK ROAD, INTO CHAMBERLAIN ROAD JACOBS AND TURN AROUND AT MANCHESTER ROAD INTERSECTION AND RETURN TO GLEBELANDS TAXI RANK.				
12.3	2206LS2206LS00053428 - GLEBELANDS (SOUTH COAST) TO MOBENI FROM GLEBELANDS TAXI RANK ON SOUTH COAST ROAD TO MOBENI FROM GLEBELANDS TAXI RANK, ALONG SOUTH COAST ROAD, TO TEHUIS (UMLAZI LODGE) AND RETURN TURNING LEFT INTO SOUTH COAST ROAD AND ALONG SOUTH COAST ROAD AND PROCEED TURNING AROUND AT SOUTH COAST ROAD AND GRIMSBY ROAD(MOBENI) INTERSECTION AND RETURN TO GLEBELANDS TAXI RANK.				

		transport Department: Transport Province of KwaZulu-Natal		GAZETTE LGKZNG18-2020-DEC REGION: ALL
1)	Application Nur	nber: APP0126379	2)	Gazette Number: LGKZNG18-2020-DEC
3)	Applicant: TT SI ID NO. 55101507 Association: MA		4)	Applicant Address: PO BOX 7070 EMPANGENI RAIL 3910
5)	Existing Licence ID NO. 55030854	e Holder: J SHANDU 182089	6)	Existing Licence Holder Address: P O BOX 7070 EMPANGENI RAIL 3910
7)	Type of applicat	ion: DECEASED TRANSFER	8)	Operating Licence Number: LGKZN0703000989
9)	Vehicle Type: M	INIBUS	10)	1 X 15 (SEATED) + 0 (STANDING)
11)	Region: UTHUN	GULU		
12.1	2207XJ2207XJ00146208 - D1558 AT NDABAYAKHE TO EMPANGENI FROM D1558 AT NDABAYAKHE INTO R102 AND PROCEED WITH R102 TO NINIAS OFF-LOAD AND PICK-UP AND PROCEED STRAIGHT TO THE TRAFFIC CIRCLE INTO TANNER ROAD TURN RIGHT TO B -RANK AXI RANK OFF-LOAD AND PROCEED, TURN RIGHT TO JOIN TO TANNER ROAD INTO THE OLD MAIN ROAD TOWARDS EMPANGENI TURN RIGHT INTO MAXWELL STREET OFF-LOAD AND PICK -UP AND RETURN WITH THE SAME ROUTES.			
12.2	FROM INIWE TA STRAIGHT TO T	RAFFIC CIRCLE PROCEED TO TANNER ROAD AND VIA	B-RANK AND	TON OFF-LOAD AND PICK UP AND RETURN TO R102, PROCEED FURN LEFT AND JOIN TANNER ROAD, UNTIL REACH OLD MAIN PICK-UP AND RETURN BACK WITH THE SAME ROUTES.

		transport Department: Transport Province of KwaZulu-Natal		GAZETTE LGKZNG18-2020-DEC REGION: ALL
1)	Application Nun	nber: APP0126378	2)	Gazette Number: LGKZNG18-2020-DEC
3)	Applicant: RIPP ID NO. 2007/013 Association: NC		4)	Applicant Address: P O BOX 60600 PHOENIX INDUSTRIAL PARK
5)	Existing Licence ID NO. NOT APP	Holder: NOT APPLICABLE	6)	4080 Existing Licence Holder Address: NOT APPLICABLE
7)	Type of applicat	ion: NEW OPERATING LICENCE	8)	Operating Licence Number: NOTAVAILABLE
9)	Vehicle Type: B	S	10)	1 X 60 (SEATED) + 12 (STANDING)
11)	Region: GREAT	ER NORTH		
12.1	KZPRERC282956	66 - FROM 2 PREMIER PLACE, PHOENIX INDUST	RIAL PARK TO POINT	IS WITHIN THE PROVINCE OF KWAZULU NATAL AND RETURN.

	transport Department: Transport Province of KwaZulu-Natal		GAZETTE LGKZNG18-2020-DEC REGION: ALL
1)	Application Number: APP0126381	2)	Gazette Number: LGKZNG18-2020-DEC
3)	Applicant: TT SHANDU ID NO. 5510150760083 Association: MASAKHANE TAXI ASSOCIATION	4)	Applicant Address: PO BOX 7070 EMAPNGENI RAIL
5)	Existing Licence Holder: J SHANDU ID NO. 5503085482089	6)	3910 Existing Licence Holder Address: P O BOX 7070 EMPANGENI RAIL 3910
7)	Type of application: DECEASED TRANSFER	8)	Operating Licence Number: LGKZN0703001251
9) 11)	Vehicle Type: MINIBUS Region: UTHUNGULU	10)	1 X 14 (SEATED) + 0 (STANDING)
12.1	2207XJ2207XJ00146208 - D1558 AT NDABAYAKHE TO EMPANGENI FROM D1558 AT NDABAYAKHE INTO R102 AND PROCEED WITH R102 TO CIRCLE INTO TANNER ROAD TURN RIGHT TO B - FRANK AXI RANK OFF-L MAIN ROAD TOWARDS EMPANGENI TURN RIGHT INTO MAXWELL STRE	OAD AND PR	OCEED, TURN RIGHT TO JOIN TO TANNER ROAD INTO THE OLD
12.2	2207XJ2207XJ00146209 - INIWE TAXI RANK TO EMPANGENI FROM INIWE TAXI RANK FROM INIWE TAXI RANK TO R102 AND PROCEE STRAIGHT TO TRAFFIC CIRCLE PROCEED TO TANNER ROAD AND VIA E ROAD TOWARDS EMPANGENI, TURN RIGHT INTO MAXWELL STREET OF	B-RANK AND	TURN LEFT AND JOIN TANNER ROAD, UNTIL REACH OLD MAIN

		transport		GAZETTE
2		Department: Transport		
	SAUSSILKUME SUUE	Province of KwaZulu-Natal		REGION: ALL
1)		nber: APP0126382	2)	Gazette Number: LGKZNG18-2020-DEC
3)	Applicant: BK M ID NO. 78012752	246084	4)	Applicant Address: P. O BOX 10214
	Association: ZA	MOKUHLE TAXI ASSSOCIATION (PORT SHEPS)		PORT SHEPSTONE 4240
5)	Existing Licence ID NO. 53040852	e Holder: NC MKHIZE 234087	6)	Existing Licence Holder Address: P. O BOX 10214 PORT SHEPSTONE 4240
7)	Type of applicat	tion: DECEASED TRANSFER AND NEW OPERATING	8)	Operating Licence Number: 1355765
9)	Vehicle Type: M		10)	1 X 9-16 (SEATED) + 0 (STANDING)
11) 12.1	Region: UGU-00	20054980 - 4. PORT SHEPSTONE TO JOHANNESBURG.		
12.1			RDENE 1	URN WINKELSPRUIT TO UMBUMBULU TO PIETERMARITZBURG TO
				TO WANDERERS STREET TAXI RANK JOHANNESBURG AND
12.2	2100HE21004R1	0054976 - PORT SHEPSTONE TO DURBAN		
	ROAD TO OFF L			BBERDENE, FAFA, UMKOMAAS, AMANZIMTOTI JOINING JOURNEY JRN TO PORT SHEPSTONE OFFLOAD, UMTHWALUME, HIBBERDENE
12.3	2100HE3202US1	0054979 - PORT SHEPSTONE TO MTATA		
		DERIA STREET, AND RETURN TO PORT SHEPSTONE. OFF LO		ING- KOKSTAD OFF LOAD MT AYLIFF, QUMBU, TSOLO, MT FREE TO DOCK, MURCHISON, BOBOYI, MARBURG BATES DIRECT TO PORT
12.4		0054977 - 2. PORT SHEPSTONE TO UMZINTO		
		INE TAXI RANK ALONG RYDER STREET JOINING R102 TO HIB INE TAXI RANK OFF LOAD FAFA, HIBBERDENE DIRECT TO P		N JOINING SEZELA ROAD TO UMZINTO TAXI RANK RETURN TO EPSTONE TAXI RANK.
12.5	TURN RIGHT IN HOSPITAL, DRO FROM APPROVE OFF AT IZINGOL	FO N2 AND PROCEED ALONG NO PICKING UP PASSENGERS P OFF AT RIETFLEGH PROCEED TO APPROVED TAXI RANK	, TURN I UMZIMK G R56 T TUM LE	HULU AND LOAD OFF. JRN. LEFT INTO N2 PROCEED PASS HARDING PROCEED DROP TF INTO NELSON MANDELA DRIVE TURN LEFT INTO RYDER
12.6	LEFT INTO CON RIGHT INTO R39 DROP OFF PASS APPROVED TAX INBOUND ROUT	NER STREET AND RIGHT INTO BAZLEY STREET TURN RIGH I DROP OFF AND PICK UP AT SOUTH COAST MALL AT SHELL SENGERS AT SHELLY BEACH, UVONGO, MANABA, NKONGW I RANK IN MARGATE AND OFF LOAD. E	f into n .Y beac Eni pro	DER STREET TURN RIGHT INTO DENIS SHEPSTONE STREET TURN 12 PROCEED AND TURN LEFT INTO R620, PROCEED AND TURN H RETURN ALONG R39 AND TURN RIGHT INTO R620 PROCEED CEED STRAIGHT ALONG R620 PROCEED AND TURN LEFT INTO AND DROP OFF AT MANABA, UVONGO, SHELLY BEACH AND TURN
	LEFT INTO R39 I AT VILLA MOYA BAZLEY STREET CONNOR STREE	DROP OFF AND PICK UP AT SOUTH COAST MALL, RETURN A PROCEED AND DROP OFF AT SAYIDI FET COLLEGE PROCE	LONG F ED AND OCEED	39 AND LEFT INTO R620 PROCEED AND DROP OFF AND PICK UP DROP OFF PROCEED TURN RIGHT INTO N2 TURN LEFT INTO AND DROP OFF AT PORT SHEPSTONE LIBRARY, TURN RIGHT INTO
12.7	PROCEED AND LEFT INTO R102 PROCEED STRA	TURN RIGHT INTO WOOLY STREET AND TURN LEFT INTO CO PROCEED TURN RIGHT INTO N2 NORTH PROCEED AND TU IGHT TURN RIGHT INTO APPROVED TAXI RANT AT UMZINTO	ONOR S	G RYDER STREET TURN LEFT INTO DENIS SHEPSTONE STREET TREET AND TURN RIGHT INTO AIKEN STREET, PROCEED TURN ISEZELA ROAD PROCEED ALONG OFF LOAD EMALANGENI
	INBOUND ROUT			
	PROCEED AND I CONOR STREET	ED TAXI RANK IN UMZINTO TURN LEFT INTO UMZINTO MAIN DROP OFF EFAFA, MTHWALUME, HIBBERDENE PROCEED AI AND TURN RIGHT INTO WOOLY STREET, AND LEFT INTO D APPROVED TAXI RANK IN PORT SHEPSTONE AND OFF LOA	LONG R ENIS SH	
12.8		TO N2 NO PICK UP ON N2 PROCEED AND TURN RIGHT INTO		TREET TURN RIGHT INTO NELSON MANDELA DRIVE PROCEED, STREET (R56) PROCEED TUM RIGHT INTO APPROVED TAXI RANK
	INBOUND ROUT	E:		
	MURCHISON, BH			UP ON THE ROAD TURN LEFT INTO N2, PROCEED DROP OFF AT RN LEFT INTO RYDER STREET AND INTO APPROVED TAXI RANK
12.9	KZPRERC280825 FORWARD:	51 - PORT SHEPSTONE TO BIZANA (NEW)		
	FROM APPROVE QUALITY STREE TURN LEFT INTO	T AND RIGHT INTO NELSON MANDELA DRIVE, PROCEED TU	RN LEF	TINTO NELSON MANDELA DRIVE, PROCEED TURN LEFT INTO FINTO QUALITY STREET AND RIGHT INTO OSCAR NERO STREET, IGERS ON THE ROUTE, PROCEED ALONG R61 PASS SEA VIEW, < IN BIZANA AND OFF-LOAD.
	FROM APPROVE RANK LEFT INTO	ED TAXI RANK BIZANA INTO R61 PROCEED ALONG R61 NO P D N2 PROCEED TURN RIGHT INTO OSCAR NERO STREET AN ELA DRIVE AND TURN LEFT INTO RYDER STREET AND INTO	ID TURN	

	transport Department: Transport Province of K			GAZETTE LGKZNG18-2020-DEC REGION: ALL
1)	Application Number: APP0126384		2)	Gazette Number: LGKZNG18-2020-DEC
3)	Applicant: MR NTAKA ID NO. 7606065429083 Association: MASAKHOKUHLE TA	XI OWNERS ASSOCIATION	4)	Applicant Address: 75 ASIRAL DURBAN KWAZULU NATAL
				4066
5)	Existing Licence Holder: NOT APF ID NO. NOT APPLICABLE	LICABLE	6)	Existing Licence Holder Address: NOT APPLICABLE
7)	Type of application: NEW OPERA	TING LICENCE	8)	Operating Licence Number: NOTAVAILABLE
9)	Vehicle Type: MINIBUS		10)	1 X 15 (SEATED) + 0 (STANDING)
11)	Region: NINGIZMU 2			
12.1	SOUTH COAST ROAD, ALONG SOUTH MOORE ROAD, INTO WARWICK AVEN STREET LEFT INTO LEOPOLD STREI RANK NO.99 ON MARKET(DURBAN). 1.2.RETURN DURBAN TO GLEBELAN UMBILO ROAD, INTO SARNIA ROAD, I TEHUIS (UMLAZI LODGE) TO DROP (SOUTH COAST, ALONG SOUTH COA H COAST ROAD INTO EDWIN SWALE JUE RIGHT INTO ALICE STREET AND ET, RIGHT INTO WARWICK AVENUE, F DS TAXI RANKFROM RANK NO.99 OF NTO EDWIN SWALES VC DRIVE, RIGH DFF PASSENGERS AND RETURN PR	S VC DRIVE, PRIGHT INTO RIGHT INTO N MARKET R HT INTO SOU ROCEEDING	O TEHUIS (UMLAZI LODGE)AND RETURN TURNING LEFT INTO INTO SARNIA ROADINTO UMBILO ROAD,INTO GALE STREET,INTO O SOLDIERS WAY,RIGHT INTO PINE STREET,RIGHT INTO RUSSELL ALICE STREET,RIGHT INTO MARKET ROAD AND PROCEED TO OAD,ALONG MARKET ROAD,INTO WILLIAMS / SYDNEY ROAD INTO ITH COAST ROAD,INTO THE M30,PROCEED TURNING RIGHT INTO STRAIGHT INTO OLD SOUTH COAST ROAD AND PROCEED TO Y,INTO M30 OFF-RAMP AND PROCEED AS PER 1-2 ABOVE.
12.2		ONG SOUTH COAST ROAD TO TEHU D,RIGHT INTO DURANTA ROAD,LEFT	F INTO LANS	ODGE)AND RETURN TURNING LEFT INTO SOUTH COAST DOWNE ROAD,RIGHT INTO LERWICK ROAD, INTO CHAMBERLAIN TURN TO GLEBELANDS TAXI RANK.
12.3		SOÙTH COAST ROÁD TO MOBENI FF NING LEFT INTO SOUTH COAST ROA	AD AND ALON	ANDS TAXI RANK,ALONG SOUTH COAST ROAD,TO TEHUIS IG SOUTH COAST ROAD AND PROCEED TURNING AROUND AT O GLEBELANDS TAXI RANK.

	transport Department: Transport Province of KwaZulu-Natal		GAZETTE LGKZNG18-2020-DEC REGION: ALL
1)	Application Number: APP0126385	2)	Gazette Number: LGKZNG18-2020-DEC
3)	Applicant: MR NTAKA ID NO. 7606065429083 Association: MASAKHOKUHLE TAXI OWNERS ASSOCIATIO	4) DN	Applicant Address: 75 ASIRAL DURBAN KWAZULU NATAL
			4066
5)	Existing Licence Holder: NOT APPLICABLE ID NO. NOT APPLICABLE	6)	Existing Licence Holder Address: NOT APPLICABLE
7)	Type of application: NEW OPERATING LICENCE	8)	Operating Licence Number: NOTAVAILABLE
9)	Vehicle Type: MINIBUS	10)	1 X 13 (SEATED) + 0 (STANDING)
11)	Region: NINGIZMU 2		
12.1	 2206LS2206LS00053426 - GLEBELANDS TO DURBAN FROM GLEBELANDS TAXI RANK ON SOUTH COAST, ALONG SOUTH COAST ROAD TO TEHUIS (UMLAZI LODGE)AND RETURN TURNING LEFT INTO SOUTH COAST ROAD, ALONG SOUTH COAST ROAD INTO EDWIN SWALES VC DRIVE, INTO SARNIA ROADINTO UMBILO ROAD, INTO GALE STREET, INTO MOORE ROAD, INTO WARWICK AVENUE RIGHT INTO ALICE STREET AND RIGHT INTO SOLDIERS WAY, RIGHT INTO PINE STREET, RIGHT INTO RUSSEL STREET LEFT INTO LEOPOLD STREET, RIGHT INTO WARWICK AVENUE, RIGHT INTO ALICE STREET, RIGHT INTO MARKET ROAD AND PROCEED TO RANK NO.99 ON MARKET (DURBAN). 1.2.RETURN DURBAN TO GLEBELANDS TAXI RANKFROM RANK NO.99 ON MARKET ROAD, ALONG MARKET ROAD, INTO WILLIAMS / SYDNEY ROAD INT UMBILO ROAD, INTO SARNIA ROAD, INTO EDWIN SWALES VC DRIVE, RIGHT INTO SOUTH COAST ROAD, INTO THE M30, PROCEED TURNING RIGHT INTO GLEBELANDS TAXI RANK.ALTERNATIVELYMARKET ROAD, INTO SOURTHEN FREEWAY, INTO MOS STRADA AND PROCEED TO GLEBELANDS TAXI RANK.ALTERNATIVELYMARKET ROAD, INTO SOURTHEN FREEWAY, INTO M30 OFF-RAMP AND PROCEED AND PROCEED TO 		
12.2	2206LS2206LS00053427 - SOUTH COAST ROAD TO JACOBS FROM: GLEBELANDS TAXI RANK ALONG SOUTH COAST ROAD T ROAD,RIGHT INTO HIMALAYAS ROAD,RIGHT INTO DURANTA RO. ROAD JACOBS AND TURN AROUND AT MANCHESTER ROAD INT	AD,LEFT INTO LANS	DOWNE ROAD, RIGHT INTO LERWICK ROAD, INTO CHAMBERLAIN
12.3	2206LS2206LS00053428 - GLEBELANDS (SOUTH COAST) TO MOB FROM GLEBELANDS TAXI RANK ON SOUTH COAST ROAD TO MC (UMLAZI LODGE) AND RETURN TURNING LEFT INTO SOUTH COA SOUTH COAST ROAD AND GRIMSBY ROAD(MOBENI) INTERSECT	BENI FROM GLEBE	NG SOUTH COAST ROAD AND PROCEED TURNING AROUND AT

		transport Department: Transport Province of KwaZulu-Natal		GAZETTE LGKZNG18-2020-DEC REGION: ALL
1)	Application Nun	nber: APP0126390	2)	Gazette Number: LGKZNG18-2020-DEC
3)	Applicant: TJ DI ID NO. 77122752 Association: MA		4)	Applicant Address: P O BOX 738 GREYTOWN 3250
5)	Existing Licence ID NO. NOT APP	e Holder: NOT APPLICABLE PLICABLE	6)	Existing Licence Holder Address: NOT APPLICABLE
7)	Type of applicat	ion: NEW OPERATING LICENCE	8)	Operating Licence Number: NOTAVAILABLE
9)	Vehicle Type: M	INIBUS	10)	1 X 15 (SEATED) + 0 (STANDING)
11)	Region: UMGUN	IGUNDLOVU		
12.1	FROM SHANE V	0054924 - ESHANE TO GREYTOWN IA D1627 AND R74, PASS WELGEGUND GARAGE TC E VIA SAME ROUTE.) GREYTOWN TUP	RN LEFT TO SURGENT STREET OFFLOAD AND LOAD PASSENGERS
12.2	2202C72202C700054929 - ENTEMBENI TO GREYTOWN FROM NTEMBISWENI VIA D1327 TO R74 PASS WELGEGUND GARAGE TO GREYTOWN TURN LEFT TO MATLAND STREET RIGHT INTO SURGENT STREET TO THE RANK OFF LOAD AND LOAD BACK TO MATIMATOLO VIA SAME ROUTE.			
12.3	FROM MATIMAT	0054926 - MATIMATOLO TO DURBAN OLO VIA D1627, TURN LEFT TO R74, PASS WELGEG SURG, JOIN N3 AGAIN TO DURBAN, OFFLOAD PASS	GUND GARAGE THE ENGERS TO BER	IROUGH GREYTOWN, JOIN R33, PASS NEW HANOVER, PASS EA STREET AND LOAD BACK TO MATIMATOLO USING THE SAME
12.4	FROM SHANE V	0054927 - ESHANE TO KRANSKOP IA D1627 PASS AHRENS TURN RIGHT TO R74, TURN ACK TO MATIMATOLO VIA SAME ROUTE.	N LEFT TO KRANS	SKOP , TURN LEFT TO THE RANK OFFLOAD AND LOAD

		transport Department: Transport		GAZETTE LGKZNG18-2020-DEC
	AND AND A SALVE	Province of KwaZulu-Natal		REGION: ALL
1)	Application Nun	nber: APP0126391	2)	Gazette Number: LGKZNG18-2020-DEC
3)	Applicant: OS M ID NO. 72081805 Association: IN/		4)	Applicant Address: C207 ETAFULENI AREA INANDA 4309
5)	Existing Licence ID NO. 70101653	e Holder: F MAPHUMULO 329089	6)	Existing Licence Holder Address: 9 CRACKER CLOSE NEWLANDS EAST, DURBAN KWAZULU-NATAL KWA-ZULU NATAL 4037
7)	Type of applicat	tion: DECEASED TRANSFER AND NEW OPERATING	8)	Operating Licence Number: LGKZN1403000299
9)	Vehicle Type: M	IINIBUS TAXI	10)	1 X 9-16 (SEATED) + 0 (STANDING)
11)	Region: GREAT	ER NORTH		
12.1	CONGO TO DUF FROM THE STAI TURNING RIGHT TURN LEFT INTC AND PROCEED PROCEED TO C ALTERNATIVELY UMGENI ROAD,- STREET, LEFT II	RTING POINT AT EMSTHEBHENI TAXI RANK ON M25/MR93, A I INTO UN-NAMED ROAD AND PROCEED TO CONGO AND RE D MR93, ALONG MR93, INTO KWAMASHU HIGHWAY (M25), IN TO SOLDIER'S WAY TAXI RANK), OR (RIGHT INTO LEOPOLD ENTENARY ROAD TAXI RANK). Y (LEFT INTO ARGYLE ROAD, RIGHT INTO BRICKHILL ROAD, I NTO ORDNANCE ROAD, LEFT INTO SOLDIER'S WAY, RIGHT	ALONG M ETURN A ITO NOR STREET NTO POI INTO QU	R93 AROUND THE CIRCLE, TURNING RIGHT INTO M27, ALONG M27, LONG THE SAME ROUTE TURNING LEFT INTO M27, ALONG M27, TH COAST ROAD (R12), INTO UMGENI ROAD,-(INTO SOLDIER'S WAY , RIGHT INTO WARWICK AVENUE, INTO CENTENARY ROAD, AND NT ROAD, RIGHT INTO BAY TERRACE, RIGHT INTO STANGER EEN STREET, RIGHT INTO FIELD STREET AND PROCEED TO
	WARWICK AVEN RUSSEL STREE RANK. RIGHT IN SOLDIER'S WAY	T, LEFT INTO LEOPOLD SREET, RIGHT INTO WARWICK AVEI TO LEOPOLD STREET, RIGHT INTO WARWICK AVENUE, RIG TAXI RANK.	ry Roae Nue, Int Ht Into	ISSEL STREET, LEFT INTO LEOPOLD STREET, RIGHT INTO) TAXI RANK. SOLDIER'S WAY, RIGHT INTO PINE STREET, INTO O CENTENARY ROAD AND PROCEED TO CENTENARY ROAD TAXI ALICE STREET, RIGHT INTO SOLDIER'S WAY AND PROCEED TO
12.2	NAMIBIA TO DUI FROM THE STAF POLICE STATIO ROAD TO NAMIE NEWLANDS EXF M21 OFF-RAMP,	RTING POINT AT EMTSHEBHENI TAXI RANK ON M25/MR93, A N, ALONG NEWLANDS EXPRESS WAY, TURNING INTO F16 T BIA, CONTINUE ALONG AN UN-NAMED ROAD, TURN RIGHT II RESS WAY, INTO MR93, ALONG MR93, INTO KWAMASHU HI	LONG M REE RO NTO F16 GHWAY	R93 AROUND THE CIRCLE, PROCEED STRAIGHT PASSING INANDA AD, ALONG F16 TREE ROAD, TURNING LEFT INTO AN UN-NAMED TREE ROAD, RIGHT INTO NEWLANDS EXPRESS WAY, ALONG (M25), ALONG M25, TURN RIGHT INTO N2, ALONG N2, LEFT INTO I9 (UMGENI ROAD), LEFT INTO M19, INTO UMGENI ROAD (R102),
12.3	INANDA GLEBE/ TRAFFIC CIRCLI DRIVE, ALONG INTO ITHENDE D	E, INTO NEWLANDS EXPRESS WAY (P138), PASSING INAND. BHEKUZULU DRIVE, TURN LEFT INTO A ROAD LEADING TO DRIVE PASSING THE FIRST LEFT, TURNING LEFT JUST BEFC	A POLICE NAMIBIA DRE ETH	NI TAXI RANK ON M25/MR93, ALONG THE M25, PASSING THE E STATION-(INTO EMASTEBHISINI OR TURN LEFT INTO BHEKUZULU AND RETURN TURNING TO BHEKUZULU DRIVE OR TURNING LEFT EMBENI BUTCHERY, ALONG THIS ROAD UNTIL THE T-JUNCTION ND PROCEED TO TAXI RANK IN EMTSHEBHENI ON M25/MR93.
12.4	FROM EMTSHEE		141, LEF1	GHWAY (M25), ALONG THE M25, LEFT INTO THE N2, ALONG THE N2, INTO AN OFF-RAMP TO UMHLANGA ROCKS DRIVE, LEFT INTO AN APPROVED TAXI RANK ON TANAGER WAY.
12.5	FROM ANY OF T INTO MR93, ALC ALONG THE N3, RIGHT INTO SOU RETURN ROUTE 4.1. FROM CENT REVERSE. 4.2. FROM SOLD IN 4.1	INTO OLD DUTCH ROAD ? (LEFT INTO CENTENARY ROAD A LDIERS WAY AND PROCEED TO SOLDIERS WAY TAXI RANK ES: TENARY ROAD TAXI RANK RETURN TO WESTERN FREEWAY	URN RIG ND PRO AND RE 7, M3 ANI 0 THE W	D RETURN TO STARTING POINT ALONG THE SAME ROUTE IN ESTERN FREEWAY (N3) AND RETURN TO THE STARTING POINT AS
12.6	INTO MR93, ALC PER(1.4) OR (1.5 2206OA21004R0	NG THE MR93, INTO KWAMASHU HIGHWAY (M25), ALONG M 5) ABOVE. 0049219 - EMTSHEBHENI TO DURBAN.	125, INTC	NORTH COAST ROAD, INTO UMGENI ROAD AND CONTINUE AS
	LEFT INTO AN C UMHLANGA ROC RETURN ROUTE UMHLANGA ROC FROM AN APPR UMHLANGA ROC ALTERNATE 1 RIGHT INTO THE (M25), RIGHT IN ALTERNATE 2 UMHLANGA ROC INTO MR93 AND RESTRICTION NO SETTING DC ONLY ON FORW	OFF-RAMP TO THE M41, RIGHT INTO THE M41, ÂLONG THE M CKS DRIVE, INTO LIGHTHOUSE ROAD, LEFT INTO TANAGER E CKS TO EMTSHEBHENI OVED TAXI RANK IN TANAGER WAY, ALONG TANAGER WAY CKS DRIVE, E ON-RAMP TO THE M41, ALONG THE M41, LEFT INTO THE N TO KWAMASHU HIGHWAY, ALONG M25, INTO MR93, AND PF CKS DRIVE, RIGHT INTO BLACKBURN ROAD, RIGHT INTO NC PROCEED TO EMTSHEBHENI TAXI RANK ON M25/MR93.	141, LEFT WAY TO 7, RIGHT 12, ALON ROCEED DRTH CO	INTO LAGOON DRIVE, RIGHT INTO LIGHTHOUSE ROAD, INTO G THE N2, LEFT INTO THE OFF-RAMP TO KWAMASHU HIGHWAY
12.7		0049220 - PUTCO DEPORT TO DURBAN VIA MSHAYAZAFE.		
		RIGHT BEFORE DEPART, PROCEED ALONG THE NARROW		AMSHAYAZAFE (OLD CASSIM STORE), PROCEED ALONG THAT ND RETURN TURNING RIGHT INTO M25 AND PROCEED AS IN (1.4)

		transport		GAZETTE
QZ		Department:		LGKZNG18-2020-DEC
		Transport		REGION: ALL
	SUIKUME SAME	Province of KwaZulu-N	latal	REGION: ALL
12.8	PUTCO DEPORT MEMEORIAL/KW JUST AFTER THI WHICH BECOME	AMAWULA, TURN LEFT INTO A RO E SPORTS GROUND, CONTINEU F S WESTHAM DRIVE, TURN RIGHT	A: EMTSHEBHENI TAXI RANK ON M25/MR93, ALONG DAD OPPOSITE THE ROAD LEADING TO THE OLD P ASSING KWASAWOTI, AT THE T-JUNCTION TURN F F PASSING THE SPORTS GROUND, TURN LEFT INTO	UTCO DEPORT, ALONG THIS ROAD TURNING LEFT RIGHT PROCEEDING UNTIL THE T-JUNCTION
12.9	FROM EMTSHEE AMATIKWE(SS), ALONG N2, LEFT NORTH COAST F	AND RETURN ALONG M27, TURN - INTO INANDA ROAD (M21) OFF-F ROAD, INTO UMGENI ROAD.	ALONG MR93, AROUND THE CIRCLE, PROCEED TU LEFT INTO MR93, ALONG MR93, INTO KWAMASHU 3AMP, LEFT INT INTO INANDA ROAD, ALONG INAND	HIGHWAY (M25), ALONG M25, RIGHT INTO N2,
12.10	2206OA21004R0	0049210 - NYONI THWELENYE TO	DURBAN	
	PROCEED ALON KWAMASHU HIG ROAD, INTO SEA	G ALONG ROAD TO NYONI THWE HWAY(M25), ALONG M25, RIGHT A COW LAKE ROAD, RIGHT INTO N	AROUND THE CIRCLE, TURNING RIGHT INTO M27, ELENYE, AND RETURN TO M27, ALONG M27, LEFT IN INTO THE N2, LEFT INTO INANDA ROAD(M21) OFF-F IORTH COAST ROAD, INTO UMGENI ROAD AND CO	JTO MR93, ALONG MR93, INTO MR936, INTO AMP, LEFT INTO INANDA ROAD, ALONG INANDA NTINUE AS PER (1.4) OR (1.5) BELOW.
12.11	2206OA21004R0	0049213 - EMSTHEBHENI TO DUR	BAN VIA EMACHOBENI (INANDA) / GWALA'S HOUSE	
	POLICE STATION PASSING (ETHE		AXI RANK ON M25/MR93, ALONG MR93,AROUND TH WAY(D138), ALONG NEWLANDS EXPRESS WAY, TUI	
	RETURN.			
	RETURN ALONG N2,LEFT INTO M INTO NORTH CO	NEWLANDS EXPRESS WAY, INTO 25 OFF-RAMP, (LEFT INTO M21 (IN	IEWLANDS EXPRESS WAY, PROCEED ALONG NEWL O MR93, ALONG MR93, INTO KWAMASHU HIGHWAY VANDA ROAD), ALONG M21, INTO SEA COW LAKE R THE OFF-RAMP, TURN LEFT INTO M19 (UMGENI RO	(M25), ALONG M25, RIGHT INTO N2, ALONG OAD, RIGHT INTO NORTH COAST ROAD, RIGHT
12.12	2206OA21004R0	0049214 - NGONGWENI TO DURB/	AN	
	P138, TURING RI CONTINUE ALON OFFICE BUILDIN	IGHT AFTER PASSING EMASTEBH NG THE ROAD TURNING RIGHT IN G AND CONTINUE PASSING ZIME	/MR93, ALONG MR93 PASSING THE TRAFFIC CIRCL IENI, CONTINUE ALONG THE ROADP138, TURNING ITO OLD MACHOBENI ROAD, ALONG OLD MACHOBE ILENI STORE CONTINUE PASSING VUSUKUKHANYA 7 AND PROCEED TO EMTSHEBHENI TAXI RANK ON	RIGHT AFTER PASSING EMASTEBHISINI, ENI ROAD, TURN LEFT NEAR THE OLD POST , PRIMARY SCHOOL. AT THE T-JUNCTION WITH M27
12.13	2206LS2206OA00	0049231 - RETURN ROUTES: DUR	BAN TO INANDA (EMTSHEBHENI TAXI RANK)	
		U HIGHWAY (M25), INTO MR93 AN	O FIELD STREET, INTO ALBERT STREET, INTO UMO ID PROCEED TO EMTSHEBHENI TAXI RANK AND TO	
	OR			
	ALONG THE N2,	LEFT INTO KWAMASHU HIGHWAY	OLD STREET, INTO CANNONGATE ROAD INTO THE Y (M25), ALONG THE M25AND PROCEED AS IN (1.4.)	
12.14	2206LS2206OA00	0049232 - FROM CENTENARY RO	AD TAXI RANK.	
	RIGHT INTO MAR HIGHWAY (M25) IN REVERSE.	RKET ROAD, LEFT INTO ALICE ST INTO M93, PROCEED TO EMTSHE	REET, LEFT INTO ALBERT STREET INTO UMGENI R BHENI TAXI RANK AND TO ANY OF THE STARTING	OAD, INTO NORTH COAST ROAD, INTO KWAMASHU POINTS MENTIONED ON THE FORWARD JOURNEY
	OR			
			AD, RIGHT INTO LEOPOLD STREET, INTO CANONG 9 KWAMASHU HIGHWAY (M25), ALONG THE M25 ANI	
12.15	FROM ANY OF T		ERS WAY DURBAN:VIA NORTH COAST ROAD:INTO MR93,ALC GENI ROAD AND CONTINUE AS PER (1.4)OR(1.5).	DNG THE MR93, INTO KWAMASUH HIGHWAY (M25)
12.16	2206OA21004R0	0049208 - 1. MTSEBHENI TO DURE	BAN VIA EKUKHANYENI.	
	ALONG M27 AND ALONG M25, RIG	BHENI TAXI RANK(DESPATCHING PROCEED INTO EKUKHANYENI, BHT INTO N2, ALONG THE N2, TUF	POINT)ONM25/MR93, ALONG MR93, AROUND THA C RETURN ALONG M27, TURNING LEFT INTO MR93, A NING LEFT AT THE OFF-RAMP TO M21(INANDA RO. NTO UMGENI ROAD AND CONTINUE AS PER(1.4) OF	ALONG MR93, INTO KWAMASHU HIGHWAY(M25), AD), LEFT INTO INANDA ROAD, INTO SEA COW
12.17	2206OA2206LS00	0049211 - 1.4 MTSHEBHENI TO DU	JRBAN VIA NGOQOKAZI.	
	M27, LEFT INTO ROAD)OFF-RAM	RTING POINT AT EMTSHEBHENI T MR93/M25, ALONG M25, INTO KW P, LEFT INTO M21, INTO SEA COV	AXI RANK ON MR25/MR93,ALONG MR93 AROUND TI A-MASHU HIGHWAY(M25), TURN RIGHT INTO N2, AI V LAKE ROAD, RIGHT INTO NORTH COAST ROAD, IN ET, RIGHT INTO WARWICK AVENUE, INTO CENTEN.	LONG THE N2, TURN LEFT INTO THE M21 (INANDA NTO SOLDIER'S WAY AND PROCEED TO SOLDIER'S

	transport Department: Transport Province of KwaZulu-Natal		GAZETTE LGKZNG18-2020-DEC REGION: ALL
1)	Application Number: APP0126392	2)	Gazette Number: LGKZNG18-2020-DEC
3)	Applicant: TJ DLAMINI ID NO. 7712275267089 Association: MATIMATOLO TAXI ASSOCIATION	4)	Applicant Address: P O BOX 738 GREYTOWN 3250
5)	Existing Licence Holder: NOT APPLICABLE ID NO. NOT APPLICABLE	6)	Existing Licence Holder Address: NOT APPLICABLE
7)	Type of application: NEW OPERATING LICENCE	8)	Operating Licence Number: NOTAVAILABLE
9)	Vehicle Type: MINIBUS	10)	1 X 15 (SEATED) + 0 (STANDING)
11)	Region: UMGUNGUNDLOVU		
12.1	2202C72202C700054924 - ESHANE TO GREYTOWN FROM SHANE VIA D1627 AND R74, PASS WELGEGUND GARAGE TO G BACK TO SHANE VIA SAME ROUTE.	REYTOWN TU	RN LEFT TO SURGENT STREET OFFLOAD AND LOAD PASSENGERS
12.2	2202C72202C700054929 - ENTEMBENI TO GREYTOWN FROM NTEMBISWENI VIA D1327 TO R74 PASS WELGEGUND GARAGE STREET TO THE RANK OFF LOAD AND LOAD BACK TO MATIMATOLO		
12.3	2202C72207KA00054926 - MATIMATOLO TO DURBAN FROM MATIMATOLO VIA D1627, TURN LEFT TO R74, PASS WELGEGUI PIETERMARITZBURG, JOIN N3 AGAIN TO DURBAN, OFFLOAD PASSEN ROUTE.	ND GARAGE TH	IROUGH GREYTOWN, JOIN R33, PASS NEW HANOVER, PASS EA STREET AND LOAD BACK TO MATIMATOLO USING THE SAME
12.4	2202C72207KA00054927 - ESHANE TO KRANSKOP FROM SHANE VIA D1627 PASS AHRENS TURN RIGHT TO R74, TURN L PASSENGERS BACK TO MATIMATOLO VIA SAME ROUTE.	EFT TO KRANS	KOP , TURN LEFT TO THE RANK OFFLOAD AND LOAD

	transport Department: Transport Province of KwaZulu		GAZETTE LGKZNG18-2020-DEC REGION: ALL
1)	Application Number: APP0126393	2)	Gazette Number: LGKZNG18-2020-DEC
3)	Applicant: FN NDLOVU ID NO. 6804240540087 Association: MASAKHOKUHLE TAXI OWNE	4) ERS ASSOCIATION	Applicant Address: E928 UMLAZI DURBAN KWA-ZULU NATAL 4066
5)	Existing Licence Holder: NOT APPLICABLE ID NO. NOT APPLICABLE	6)	Existing Licence Holder Address: NOT APPLICABLE
7)	Type of application: NEW OPERATING LICE	ENCE 8)	Operating Licence Number: NOTAVAILABLE
9)	Vehicle Type: MINIBUS	10)) 1 X 15 (SEATED) + 0 (STANDING)
11)	Region: NINGIZMU 2		
12.1	SOUTH COAST ROAD, ALONG SOUTH COAST F MOORE ROAD, INTO WARWICK AVENUE RIGHT STREET LEFT INTO LEOPOLD STREET, RIGHT RANK NO.99 ON MARKET (DURBAN). 1.2.RETURN DURBAN TO GLEBELANDS TAXI R UMBILO ROAD, INTO SARNIA ROAD, INTO EDWI TEHUIS (UMLAZI LODGE) TO DROP OFF PASSI	OAST,ALONG SOUTH COAST ROAD OADI INTO EDWIN SWALES VC DAID INTO ALICE STREET AND RIGHT IN INTO WARWICK AVENUE,RIGHT INTO ANKFROM RANK NO.99 ON MARKET N SWALES VC DRIVE,RIGHT INTO S ENGERS AND RETURN PROCEEDIN	D TO TEHUIS (UMLAZI LODGE)AND RETURN TURNING LEFT INTO RIVE,INTO SARNIA ROADINTO UMBILO ROAD,INTO GALE STREET,INTO INTO SOLDIERS WAY,RIGHT INTO PINE STREET,RIGHT INTO RUSSELL ITO ALICE STREET,RIGHT INTO MARKET ROAD AND PROCEED TO ET ROAD,ALONG MARKET ROAD,INTO WILLIAMS / SYDNEY ROAD INTO SOUTH COAST ROAD,INTO THE M30,PROCEED TURNING RIGHT INTO ING STRAIGHT INTO OLD SOUTH COAST ROAD AND PROCEED TO EWAY,INTO M30 OFF-RAMP AND PROCEED AS PER 1-2 ABOVE.
12.2		TH COAST ROAD TO TEHUIS (UMLAZ	AZI LODGE)AND RETURN TURNING LEFT INTO SOUTH COAST ANSDOWNE ROAD, RIGHT INTO LERWICK ROAD, INTO CHAMBERLAIN D RETURN TO GLEBELANDS TAXI RANK.
12.3		DAST ROÁD TO MOBENI FROM GLEE INTO SOUTH COAST ROAD AND AL	EBELANDS TAXI RANK,ALONG SOUTH COAST ROAD,TO TEHUIS ALONG SOUTH COAST ROAD AND PROCEED TURNING AROUND AT RN TO GLEBELANDS TAXI RANK.

		transport		GAZETTE
2		Department:		LGKZNG18-2020-DEC
4		Transport Province of KwaZulu-Natal		REGION: ALL
1)	Application Nur	nber: APP0126397	2)	Gazette Number: LGKZNG18-2020-DEC
3)	Applicant: BC M ID NO. 45101056 Association: FC		4)	Applicant Address: P O BOX 117 UMBUMBULU 4105
5)	Existing Licence ID NO. NOT APP	e Holder: NOT APPLICABLE PLICABLE	6)	Existing Licence Holder Address: NOT APPLICABLE
7)	Type of applicat	tion: NEW OPERATING LICENCE	8)	Operating Licence Number: NOTAVAILABLE
9)	Vehicle Type: M	IINIBUS	10)	1 X 15 (SEATED) + 0 (STANDING)
11)	Region: NINGIZ	MU 1		
12.1	2206PT21004R0	0051023 - FOLWENI TO DURBAN		
	STARTING POINT ON D994, PASSING DEPARTMENT OF AGRICULTURE, NJAPHA STORE, ZAMAKAHLE STORE, CHARLES SABLEO HIGH SCHOOL, NATHANIEN HP SCHOOL, TURN RIGHT R603, LEFT M35, LEFT OLD MAIN ROAD, INTO JEFFELS ROAD, INTO WILCOX ROAD, PASS TRADE CENTRE, RIGHT R102/PROSPECTO ROAD, LEFT N2, LEFT INTO M4, LEFT MOORE ROAD, RIGHT WARWICK AVENUE, INTO UNIVERSITY AVENUE AND PROCEED TO THE UNIVERSITY CAR PARK RANK.			
	RETURN TRIP.			
	FROM UNIVERSITY AVENUE, TURN RIGHT LANCERS ROAD, LEFT WILLS ROAD, LEFT SYRINGA ROAD, LEFT BEREA ROAD, INTO WEST STREET, RIGHT PARK STREET, INTO M4 / INKOSI ALBERT LUTHULI HIGHWAY, LEFT N2, PASS DURBAN INTERNATIONAL AIRPORT, TURN RIGHT PROSPECTON ROAD, LEFT WILCOX ROAD, INTO JEFFELS ROAD, RIGHT M35, PASSING MALUKAZI TOWNSHIP, AFTER MBHOKODWENI BRIDGE, PICK AND DROP OFF PASSENGERS, LEFT NDABEZITHA ROAD AND RANK AT FOLWENI TAXI RANK.			
12.2	2206PT2202JB00	0051019 - 2. FOLWENI TO JACOBS.		
	FROM FOLWENI TAXI RANK ON NDABEZITHA ROAD, PROCEED ALONG NDABEZITHA ROAD, TURN RIGHT M35, TURN LEFT TO OLD MAIN ROAD, INTO JEFFELS ROAD, INTO WILCOX ROAD, PASS TRADE CENTRE, TURN RIGHT TO PROSPECTON ROAD, TURN LEFT INTO N2, PASS DURBAN INTERNATIONAL AIRPORT, LEFT INTO INKOSI ALBERT LUTHULI HIGHWAY, TURN OFF MEREWENT, RIGHT DURANTA ROAD, TURN LEFT ROAD, RIGHT LERWICK ROAD, LEFT CHAMBERLAIN ROAD, LEFT BLUFF ROAD, TURN RIGHT BLAFOUR ROAD, PROCEED STRAIGHT THEN TURN LEFT INTO TEAKWOOD ROAD, INTO JACOBS ROAD, TURN AROUND AT THE M4 INTERCHANGE, BACK ALONG BALFOUR ROAD, RIGHT INTO QUALITY STREET, LEFT M4 / INKOSI ALBERT LUTHULI HIGHWAY, LEFT N2, RIGHT PROSPECTON ROAD, LEFT OLD MAIN ROAD, RIGHT TO JADWAT STREET, INTO ISIPINGO TAXI RANK.			
12.3	2206PT2206MF0	0051020 - 3. FOLWENI TO PROSPECTON.		
	ROAD, TURN RI	OVED TAXI RANK IN FOLWENI, PROCEED ALONG NDABEZIT GHT JEFFELS ROAD, INTO JOYNER ROAD, PASS TOYOTA C D MAIN ROAD, RIGHT JADWAT STREET, TO AN APPROVED F	OMPANY	D, TURN RIGHT M35, PROCEED ALONG M35, LEFT INTO OLD MAIN 7, TURN LEFT TO THE AVENUE EAST, TURN RIGHT PROSPECTON ISIPINGO.
12.4	FROM ISIPINGO PASSING MBHO POLICE STATIO	KODWENI BRIDGE, DROPPING AND PICKING OF PASSENGE	RS GOI	O M35, PROCEED TOWARDS MALUKAZI TOWNSHIP. AFTER NG TO FOLWENI, PASSING EMATSHENI AMHLOPHE, NSIMBINI, WENI POLICE STATION, TURN LEFT NDABEZITHA ROAD, INTO
12.5	2206PT2209WC0	00051021 - 4. FOLWENI TO WINKELSPRUIT.		
	ROAD, TURN RI AMANZIMTOTI,	GHT INTO KINGSWAY, OVER MBHOKODWENI BRIDGE, PASS	S ATHLO	LEFT OLD MAIN ROAD, TURN RIGHT JEFFELS ROAD, INTO JOYNER NE PARK, KINGSWAY HOSPITAL, PROCEED ALONG R102, PASS T TESTING CENTRE, ALONG R102, BECOMING KINGSWAY, INTO
12.6	2206PT2209WC0	00051022 - 5. GOLOKODO RESERVE TO ISIPINGO		
	M35, PASSING A	TAXI RANK ON JADWAT STREET, TURN RIGHT OLD MAIN R IMATSHE AMHLOPHE RESERVE, NKONKA RESERVE, NSIMB LEFT INTO ENHLE HIGH SCHOOL, TURN AROUND AT ANGL	INI POLI	RN RIGHT M35, PASSING MALUKAZI TOWNSHIP, PROCEED ALONG CE STATION, TURN LEFT GOLOKODO HIGHWAY, PASS GOLOKODO URCH, RETURN TO ISIPINGO RANK ON THE SAME ROUTE.

		transport Department: Transport Province of KwaZulu-Natal		GAZETTE LGKZNG18-2020-DEC REGION: ALL	
1)	Application Nun	nber: APP0126401	2)	Gazette Number: LGKZNG18-2020-DEC	
3)	Applicant: NR N ID NO. 69031206 Association: SIG		4)	Applicant Address: P O BOX 1248 MAIDSTONE 4380	
5)	Existing Licence ID NO. NOT APF	• Holder: NOT APPLICABLE ·LICABLE	6)	Existing Licence Holder Address: NOT APPLICABLE	
7)	Type of applicat	ion: NEW OPERATING LICENCE	8)	Operating Licence Number: 1354819	
9)	Vehicle Type: M	INIBUS	10)	1 X 15 (SEATED) + 0 (STANDING)	
11)	Region: ILEMBE				
12.1	TONGAAT TAXI TONGAAT TAXI)047549 - TONGAAT AT EMPANGENI RANK TO EMPANGENI RANK ON MARKET LANE TURN LEFT INTO R102 GENI TAXI RANK NEAR BOXER SUPERMARKET A		INGINDLOVU PASS FELIXTON TO R34 TURN LEFT AND PROCEED	
12.2	2 2202H12100CV10047545 - TONGAAT TO MAPHUMULO FROM TONGAAT TAXI RANK ON MARKET LANE TO R102 MAIN ROAD TURN LEFT TO NOODSBURG ROAD R614,TURN RIGHT INTO KWAMAZIBUKO, PASS QINISANI HIGH SCHOOL PROCEED INTO CROSS THE BRIDGE PASS UMVOTI AND PROCEED TO KWA-MAPHUMULO TAXI RANK AND RETURN ALONG THE SAME ROUTE.				
12.3	2202H12100H310047546 - TONGAAT TO PIETERMARITZBURG FROM TONGAAT TAXI RANK ON MARKET LANE TURN RIGHT ONTO MAIN ROAD (R102)INTO M41 TURN SOUTH ON THE N2 TURN WEST ON N3 TAKE CHURCH STREET OFF- RAMP INTO PIETERMARITZBURG ALONG CHURCH STREET RIGHT INTO EAST STREET, LEFT INTO PIETERMARITZ STREET (M80) TO PIETERMARITZ STREET TAXI RANK, LEFT INTO CHURCH STREET TO N3 RETURN ALONG THE SAME ROUTE.				
12.4					
12.5					
12.6					
12.7	FROM TONGAAT BOYD HIGHWAY DRIEFONTEIN T	(M4) TURN RIGHT INTO BALLITO DRIVE (M4),LE	FT INTO COMPENSA D RIGHT INTO HAWK	2 TURN LEFT ONTO WATSON HIGHWAY (M43) TURN LEFT ON LEC ITION BEACH ROAD TO DRIEFONTEIN TAXI RANK .FROM INS ROAD BALLITO DRIVE (M4) ACROSS N2 LEFT INTO R102 TO	
12.8	FROM TONGAAT	0047541 - TONGAAT TO LA MERCY " TAXI RANK ON MARKET LANE TURN LEFT AT M IN AVENUE, LEFT AT SOUTH BEACH ROAD TO R		GHT AT WATSON HIGHWAY (M43)RIGHT AT GENAZZANO ROAD, RETURN ALONG THE SAME ROUTE.	
12.9	FROM TONGAAT	0047543 - TONGAAT CBD TO BHAMSHELA TO BHAMSHELA JE TURN LEFT AT ROBOT TO R102 MAIN ROAD 1	TURN LEFT R614 TAP	KE NOORDSBURG ROAD AND PROCEED TO BHAMSHELA TAXI	
12.10	FROM TONGAAT	0047544 - TONGAAT TO CHIBINI " TAXI RANK ON MARKET LANE TURN LEFT INTO HT PASS DEDA SCHOOL AND PROCEED TO THE		URN LEFT INTO NOODSBURG ROAD (R614),PASS BHAMSHELA TA AND RETURN ALONG THE SAME ROUTE.	
12.11	FROM CHIBINI T			BHAMSHELA PASS NSUZE POLICE STATION PASS KWAMAZIBUK(NGAAT TAXI RANK AND RETURN ALONG THE SAME ROUTE.	
12.12	FROM BHAMSHE	0047554 - BHAMSHELA TO KWA-MAPHUMULO ELA TAXI RANK ROAD R614 PASS NSUZE POLICE JRN TOWARDS KWA-MAPHUMULO TAXI.	E STATION LEFT TUP	RN TO QINISANI SCHOOL CROSS THE BRIDGE TO UMVOTI T	
12.13	FROM SIQALOK	0047555 - CHARTER SERVICE : JHLE TAXI RANK TO POINTS WITHIN THE PROVI	NCE OF KWAZULU-N	NATAL ONLY. NO PICKING UP OR SETTING DOWN OF PASSENGEF	
12.14			ALTON TAXI RANK A	AND RETURN ALONG THE SAME ROUTE. RANK RETURN ALONG	
12.15	2202H12202H100 1.PASSENGERS 2. ENTRY OR RA MUST BE SUPPL	047559 - CONDITIONS MAY BE PICKED UP AND/ OR SET DOWN ONLY. NKING ON PRIVATE PROPERTY IS NOT PERMIT JED TO THE BOARD.	TED WITHOUT THE V	XI RANKS OR TAXI STOPS, WHICH SHALL EXCLUDE BUS STOPS. WRITTEN PERMISSION OF THE LANDLORD, A COPY OF WHICH A COMMON ROUTE AS CONTEMPLATED BY SECTION 88(2)(B) OF	
	ACT22 OF 2000 - SUPPLIED TO TH 4. AT RANKS WH	ITHE PICKING UP OR SETTING DOWN OF PASSEI HE BOARD. HETHER ON-STREET OR OFF-STREET ONLY THE	NGERS ON SUCH RC	E ACCOMMODATED IN THE DEMARCATED AREA MAY OCCUPY TH	
12.16	2202H12202H100 FROM TONGAAT			URN LEFT NOODSBURG ROAD R614 TURN RIGHT KWAMAZIBUKC MVOTI TAXI RANK RETURN ALONG THE SAME ROUTE.	
12.17	2202H12202IL00 FROM TONGAAT	047542 - TONGAAT CBD TO BELVERDERE TAXI RANK TO BELVEDERE JE TURN RIGHT INTO MAIN ROAD R102 TURN RI			



This gazette is also available free online at www.gpwonline.co.za

		transport		GAZETTE	
2		Department:			
		Transport		REGION: ALL	
	SISTERATE SING	Province of KwaZulu-Natal		REGION. ALL	
1)	Application Nur	nber: APP0126404	2)	Gazette Number: LGKZNG18-2020-DEC	
'	Applicant: MH F ID NO. 81091256 Association: TS		4)	Applicant Address: PO BOX 10380 ASHWOOD 3605	
	Existing Licence ID NO. NOT APF	e Holder: NOT APPLICABLE PLICABLE	6)	Existing Licence Holder Address: NOT APPLICABLE	
7)	Type of applicat	ion: NEW OPERATING LICENCE	8)	Operating Licence Number: NOTAVAILABLE	
	Vehicle Type: M		10)	1 X 15 (SEATED) + 0 (STANDING)	
	Region: DURBA				
12.1	USING THE SAM N3 FREEWAY TO ROAD AND TUR RETURN FROM PROCEED ALON FORWARD ROU	DWARDS DURBAN, DRIVE ALONG N3 AND TURN LEF N LEFT INTO LANCERS ROAD THEN RIGHT INTO WI RANK 107 ALONG WARWICK AVENUE AND TURN LE IG AND TURN LEFT ON AN OFF RAMP INTO RICHMC TE IN REVERSE.	THEN LEFT AGAI FT INTO BEREA R LLS ROAD AND LE FT INTO CANNON	N INTO RICHMOND ROAD (M1), RIGHT TURN INTO AN ON RAMP TO OAD NORTH, RIGHT INTO BOTANIC GARDENS, LEFT INTO BEREA EFT INTO WARWICK AVENUE AND PARK IN RANK NO.107. IGATE ROAD, RIGHT JOINING AN ON RAMP INTO N3 FREEWAY. ND DRIVE BACK TO THE STARTING POINT USING THE SAME	
12.2		0049305 - CHARTER SERVICE ERVICES FROM TSHELIMNYAMA TAXI RANK TO PO	INTS WITHIN KWA	ZULU-NATAL AND RETURN.	
12.3		0049306 - CONDITIONS:			
12.4	 N.B. ALL PASSENGERS WILL BE PICKED UP AND DROPPED OF IN AREAS DESIGNATED BY ETHEKWINI MUNICIPALITY FOR SUCH PURPOSES. N.D. PICK UP OF PASSENGERS WILL BE EFFECTED IN AREAS WHICH DO NOT FALL UNDER THE JURISDICTION OF THE ASSOCIATION SAVE PASSENGERS WHO ARE BEING CONVEYED DIRECTLY TO THE STARTING POINT. PASSENGERS MAY BE PICK UP AND SET DOWN ONLY AT DESIGANTED TAXI RANK OR TAXI STOPS, WHICH SHALL EXCLUDE BUS STOPS. PANSENGERS MAY BE PICK UP AND SET DOWN ONLY AT DESIGANTED TAXI RANK OR TAXI STOPS, WHICH SHALL EXCLUDE BUS STOPS. INTRY OR RANKING ON PRIVATE PROPERTY IS NOT PERMITTED WITHOUT THE WRITTEN PERMISSION OF THE LANDLORD, A COPY OF WHICH MUST BE SUPPLIED TO THE BOARD. WITHOUT HAVING ENTERED INTO AN AGREEMENT WITH OTHER OPERATORS ON A COMMON ROUTE, AS CONTEMPLATED BY SECTION 88(2) (B) ACT 22 0F 2000, THE PICKING UP OR SETTING OF PASSENGERS ON SUCH ROUTE IS NOT PERMITTED. A COPY OF SUCH AGREMNET MUST BE SUPPLIED TO THE BOARD. AT RANKS, WHETHER ON-STREET OR OFF-STREET, ONLY THE TAXIS THAT CAN BE ACCOMODATED IN THE DEMARCATED AREA MAY OCCUPY T RANK. EXCESS VEHICLES MUST HOLD ELSEWHERE. RARK PERMITS OR LETTERS OF AUTHORITY MUST BE PRODUCED IN RESPECT OF ALL RANKS IN MUNICIPAL AREAS, IN PARTICULAR MAJOR TOWNS AND CITIES AND IN PARTICULAR INTER-PROVINCIAL DESTINATIONS. THE ALLOCATION OF ANY ROUTE OR PORTION OF A ROUTE IS SUBJECT TO THE CONDITION THAT IT HAS BEEN APPROVED AND ALLOCATED IN GOOD FAITH AND THAT SUCH ROUTE WILL BE INVALID SHOULD IT TRANSPIRE THAT THE ROUTE OR PORTION THEREOF WILL, OR HAS CAUSED CONFLICT DUE TO IT HAVING BEEN APPROVED BASED ON INCORRECT OR FALSE INFORMATION SUPPLIED TO THE BOARD OR AS A RESULT OF A ERROR. IN SUCH NOUTE WILL BE INVALID SHOULD IT TRANSPIRE THAT THE ROUTE OR PORTION THEREOF WILL, OR HAS CAUSED CONFLICT DUE TO IT HAVING BEEN APPROVED BASED ON INCORRECT OR FALSE INFORMATION SUPPLIED TO THE BOARD OR AS A RESULT OF A ERROR. IN SUCH INSTANCE THE OPERATING LICENCE M				
12.4	FROM TSHELIM	O AUBREY ROAD. LEFT INTO GILLITS ROAD AND TH ANFIELD ROAD AND RIGHT AGAIN INTO RICHMOND	HEN LEFT INTO W	ONG RICHMOND ROAD M1 TURN LEFT INTO SWANFIELD ROAD, ESTMEAD TAXI STOP AND RETURN ALONG GILLITS ROAD, TURN 'E BACKWARDS TO THE STARTING POINT USING THE FORWARD	
12.5	2206R12206RK0	0049302 - TSHELIMNYAMA TO PINETOWN			
	FORWARD ROUTE:FROM TSHELIMNYAMA TAXI RANK TURN LEFT INTO ABBOT FRANCIS ROAD, THEN LEFT INTO RICHMOND ROAD (M1). DRIVE ALONG AND THEN TURN LEFT INTO ALEXANDER ROAD AND LEFT INTO ALBERT ROAD. RIGHT TURN INTO WESTMEAD ROAD AND LEFT INTO EMMAUS ROAD. DRIVE ALONG THE RESIDENTIAL AREA AT EMMAUS TO A DESIGNATED PICK-UP POINT/ DROP-OFF POINT AND PROCEED ALONG EMMAUS ROAD. TURN RIGHT INTO WESTMEAD ROAD, THEN LEFT INTO RICHMOND ROAD BECOMING OLD MAIN ROAD (M31). TURN RIGHT INTO ANDERSON STREET AND PROCEED TO ANDERSON TAXI RANK IN PINETOWN RETURN ROUTE BACK TO THE STARTING POINT AT TSHELIMNYAMA: FROM ANDERSON TAXI RANK TURN LEFT INTO ANDERSON STREET INTO OLD MAIN ROAD (M31) BECOMING RICHMOND ROAD, DRIVE BACKWARDS TO ALL DROP-OFF POINTS USING THE FORWARD ROUTE IN REVERSE.				
12.6	PASSENGERS, I	LEFT TO UMHLATHUZANA ROAD, LEFT TO ABOTT F	RANCIS, PICK UP	K UP PASSENGERS, RIGHT TO NKAZIMULO ROAD, PICK UP PASSENGERS, LEFT TO M13, TURN LEFT TO PIONEER ROAD, SET O OLD MAIN ROAD (R103), TURN RIGHT TO HILLCREST TAXI RANK.	
12.7	PASSENGERS, I N3, OFF RAMP T	EFT TO UMHLATHUZANA ROAD, LEFT TO ABOTT F	RANSIS, PICK UP SHEPSTONE ROAI	K UP PASSENGERS, RIGHT TO NKAZIMULO ROAD, PICK UP PASSENGERS, LEFT TO M1 (RICHMOND ROAD), TURN RIGHT TO D) BECOMES, QASHANA KHUZWAYO, RIGHT TO ESCOM ROAD, DN THE SAME ROUTE TO TSHELIMNYAMA.	
12.8	PASSENGERS, I RIGHT TO R.K. K ALTERNATIVE	LEFT TO UMHLATHUZANA ROAD, LEFT TO ABOTT FI KHAN CIRCLE INTO R.K. KHAN HOSPITAL AND RETU	RANSIS, PICK UP IRN ON THE SAME		
	ALTERNATIVE FROM TSHELIMNYAMA TAXI RANK TO UHLATHUZANA ROAD, PICK UP PASSENGERS, RIGHT TO NKAZIMULO ROAD, PICK UP PASSENGERS, LEFT TO UMHLATHUZANA ROAD, LEFT TO ABOTT FRANSIS, PICK UP PASSENGERS, RIGHT TO M1, LEFT TO HANS DETTMAN (M34), RIGHT TO KLAARWATER ROAD, SET DOWN PASSENGERS, LEFT TO WINGEN ROAD, RETURN ON WINGEN ROAD AT GLEN RIDGE PRIMARY SCHOOL, SET DOWN PASSENGERS LEFT TO KLAARWATER ROAD, TURN RIGHT TO GRANADA STREET, INTO CROSSMOOR STREET, LEFT TO MOORCROSS STREET, JOIN R.K. KHAN CIRCLE TO R.K. KHAN HOSPITAL AND RETURN THE SAME ROUTE TO TSHELIMNYAMA.				

		transport Department: Transport Province of KwaZulu-Natal		GAZETTE LGKZNG18-2020-DEC REGION: ALL
1)	Application Nun	nber: APP0126409	2)	Gazette Number: LGKZNG18-2020-DEC
3)	Applicant: MB N ID NO. 70120955 Association: MA		4)	Applicant Address: R 460 UMLAZI 4066
5)	Existing Licence ID NO. NOT APP	e Holder: NOT APPLICABLE PLICABLE	6)	Existing Licence Holder Address: NOT APPLICABLE
7)	Type of applicat	ion: NEW OPERATING LICENCE	8)	Operating Licence Number: NOTAVAILABLE
9)	Vehicle Type: M	INIBUS	10)	1 X 15 (SEATED) + 0 (STANDING)
11)	Region: NINGIZI	MU 2		
12.1	FROM GLEBELA SOUTH COAST F MOORE ROAD, IN STREET LEFT IN RANK NO.99 ON 1.2.RETURN DUF UMBILO ROAD, II TEHUIS (UMLAZI	ROAD,ALONG SOUTH COAST ROAD INTO EDWIN SWALE NTO WARWICK AVENUE RIGHT INTO ALICE STREET AN ITO LEOPOLD STREET,RIGHT INTO WARWICK AVENUE, MARKET(DURBAN). RBAN TO GLEBELANDS TAXI RANKFROM RANK NO.99 C NTO SARNIA ROAD,INTO EDWIN SWALES VC DRIVE,RIG I LODGE) TO DROP OFF PASSENGERS AND RETURN P	ES VC DRIVE, D RIGHT INTO RIGHT INTO NMARKET R HT INTO SOU ROCEEDING	O TEHUIS (UMLAZI LODGE)AND RETURN TURNING LEFT INTO INTO SARNIA ROADINTO UMBILO ROAD,INTO GALE STREET,INTO O SOLDIERS WAY,RIGHT INTO PINE STREET,RIGHT INTO RUSSELL ALICE STREET,RIGHT INTO MARKET ROAD AND PROCEED TO OAD,ALONG MARKET ROAD,INTO WILLIAMS / SYDNEY ROAD INTO ITH COAST ROAD,INTO THE M30,PROCEED TURNING RIGHT INTO STRAIGHT INTO OLD SOUTH COAST ROAD AND PROCEED TO YINTO M30 OFF-RAMP AND PROCEED AS PER 1-2 ABOVE.
12.2	FROM: GLEBELA ROAD, RIGHT IN		T INTO LANS	ODGE)AND RETURN TURNING LEFT INTO SOUTH COAST DOWNE ROAD,RIGHT INTO LERWICK ROAD, INTO CHAMBERLAIN TURN TO GLEBELANDS TAXI RANK.
12.3	FROM GLEBELA (UMLAZI LODGE		AD AND ALON	LANDS TAXI RANK,ALONG SOUTH COAST ROAD,TO TEHUIS NG SOUTH COAST ROAD AND PROCEED TURNING AROUND AT O GLEBELANDS TAXI RANK.

		transport Department: Transport Province of KwaZulu-Natal		GAZETTE LGKZNG18-2020-DEC REGION: ALL
1)	Application Nun	nber: APP0126414	2)	Gazette Number: LGKZNG18-2020-DEC
3)	Applicant: B MA ID NO. 65121401 Association: PH		4)	Applicant Address: 101 CRESTVALE PLACE RYDALVALE PHOENIX 4068
5)	Existing Licence ID NO. NOT APF	e Holder: NOT APPLICABLE LICABLE	6)	Existing Licence Holder Address: NOT APPLICABLE
7)	Type of applicat	ion: NEW OPERATING LICENCE	8)	Operating Licence Number: 1261101
9)	Vehicle Type: M	INIBUS TAXI	10)	1 X 9-16 (SEATED) + 0 (STANDING)
11)	Region: GREAT	ER NORTH		
12.1	FROM PHOENIX PHOENIX HIGHV PASSENGERS, L UP PASSENGER RIGHT TO WHIT	VAY, PICK UP PASSENGERS, RIGHT TO LONG BURY, PICK U LEFT TO FERNHAM DRIE, PICK UP PASSENGERS INTO INDUS S, RIGHT TO ABERDARE DRIVE PICK UP PASSENGERS RIGH E HOUSE AND RETURN TO PHOENIX ON THE SAME ROUTE.	P PASSE STRIAL F	EFT TO LONGCROFT ROAD, PICK UP PASSENGERS, RIGHT TO NGERS, CROSS PHOENIX HIGHWAY TO LENHAM DRIVE PICK UP PARK DRIVE PICK UP PASSENGERS LEFT TO HUNSLET DRIVE PICK HOENIX HIGHWAY, PICK UP PASSENGERS TO HILLHEAD DRIVE
12.2	2 KZPRERC2759447 - INNER CIRCLE UNIT 1, 2, 3, 4, 7 AND 8 FROM PHOEMIX TAXI RANK NO.86, LEFT TO LONGCROFT PICK UP PASSENGERS, RIGHT TO PHOENIX HIGHWAY PICK UP PASSENGERS, RIGHT TO RIDGECRORT DRIVE PICK UP PASSENGERS, RIGHT TO LONGBURRY DRIVE PICK UP PASSENGERS, LEFT TO CROFTBURY DRIVE PICK UP PASSENGERS, LEFT TO EASTBURY DRIVE PICK UP PASSENGERS, RIGHT TO WHITE HOUSE SHOPPING CENTRE. FROM WHITE HOUSE SHOPPING CENTRE INTO R103 LEFT INTO PHOENIX HIGHWAY, LEFT TO GREENBURY DRIVE, LEFT TO DALEVIEW DRIVE, LEFT TO STONEBRIDGE DRIVE, LEFT T RISEGATE DRIVE, LEFT TO STONEBRIDGE DRIVE AGAIN, RIGHT TO GREENBURY DRIVE, LEFT TO TOWER ROAD, LEFT TO CARDINAL ROAD, RIGHT T STONEBRIDGE DRIVE, LEFT TO ACARA STREET, LEFT TO STONEBRIDGE DRIVE, LEFT TO PHOENIX HIGHWAY, RIGHT TO PHOENIX PLAZA TAXI RANK NO.86.			
12.3	KZPRERC2759496 - INNER CIRCLE UNIT 1, 2, 3, 4, 5, 6, 7, 8, 9, 10, 11, 12 AND 13 FROM PHOENIX TAXI RANK NO. 86 TO PANDORA ROAD, RIGHT TO LONGCROFT PICK UP PASSENGERS, RIGHT TO LONGBURY DRIVE PICK UP PASSENGERS, INTO LENHAM DRIVE PICK UP PASSENGERS, LEFT TO WHETSTONE DRIVE, PICK UP PASSENGERS, LEFT TO BROOKSTONE DRIVE PI UP PASSENGERS AND RETURN AT THE CLINIC, PICK UP PASSENGERS, LEFT TO FERNHAM DRIVE PICK UP PASSENGERS, LEFT TO PHOENIX INDUTRIAL PARK PICK UP PASSENGERS RIGHT TO PHOENIX HIGHWAY PICK UP PASSENGERS LEFT TO CLAYFIELD DRIVE PICK UP PASSENGERS, LEFT TO CRANBROOK DRIVE PICK UP PASSENGERS, RIGHT TO ROCKFORD DRIVE, LEFT TO REDBURY DRIVE, LEFT TO RUSTON PLACE PICK UP PASSENGERS, LEFT TO PHOENIX HIGHWAY PICK UP PASSENGERS, RIGHT TO RIO3 INTO WHITE HOUSE AND RETURN ON THE SAME ROUTE.			
12.4				NUE PICK UP PASSENGERS INTO TATFORD AVENUE PICK UP DRD AVENUE PIC UP PASSENGERS, RIGHT TO LENHAM DRIVE PICK AVELEN CRESCENT PICK UP PASSENGERS RIGHT TO NEDLEN S LEFT TO NORTHCROFT DRIVE PICK UP PASSENGERS, LEFT TO SSENGERS RIGHT TO LENHAM DRIVE PICK UP PASSENGERS, JP PASSENGERS, LEFT TO IVERHAM ROAD, PICK UP STHAM ROAD PICK UP PASSENGERS AND TURN BACK AT W ROAD, PICK UP PASSENGERS LEFT TO BROOKSFERN ROAD, TO HEXHAM, LEFT TO TWICKENHAM PLACE PICK UP PASSENGERS M PICK UP PASSENGERS RIGHT TO JG CHAMPION DRIVE PICK UP
12.5				
12.6	KZPRERC2759643 - TERRANCE MANOR ROUTE UNTI 15, 19, 20, 23 AND 24 FROM PHOENIX PLAZA RANK NO.86 PICK UP PASSENGERS, RIGHT TO PANDORA ROAD PICK UP PASSENGERS RIGHT TO PHARTHENON STREET PIC UP PASSENGERS RIGHT TO CHARTFORD DRIVE PICK UP PASSENGERS, RIGHT TO CHARTFORD DRIVE PICK UP PASSENGERS, LEFT TO SUNFORD DRIVE PICK UP PASSENGERS, RIGHT TO ALLENFORD DRIVE PICK UP PASSENGERS, LEFT TO DIPSIDE ROAD PICK UP PASSENGERS, LEFT TO HANNAFORD DRIVE PICK UP PASSENGERS, LEFT TO CANEHAVEN DRIVE PICK UP PASSENGERS, INTO BROOKDALE DRIVE PICKUP PASSENGERS, LEFT TO CARDHAM DRIVE AND RETURN ON CARDHAM DRIVE TO JOIN CRESTBROOK DRIVE, LEFT TO PALMVIEW DRIVE PICK UP PASSENGERS LEFT TO TENANCE PARK DRIVE PICK UP PASSENGERS, RIGHT TO CENTRAL PARK DRIVE PICKUP PASSENGERS, RIGHT TOPALMVIEW DRIVE PICKUP PASSENGERS, RIGHT TO CRESTBROOK DRIVE PICK UP PASSENGERS, LEFT TO BROOKDALE DRIVE PICK UP PASSENGERS TO CANEHAVEN DRIVE PICK UP PASSENGERS, RIGHT TO CANEHAVEN DRIVE PICK UP PASSENGERS, RIGHT TOPALMVIEW DRIVE PICKUP PASSENGERS, RIGHT TO CRESTBROOK DRIVE PICK UP PASSENGERS, LEFT TO BROOKDALE DRIVE PICK UP PASSENGERS TO CANEHAVEN DRIVE PICK UP PASSENGERS, RIGHT TO HANNAFORD DRIVE PICK UP PASSENGERS, RIGHT TOPALMVIEW DRIVE PICKUP PASSENGERS, RIGHT TO HANNAFORD DRIVE PICK UP PASSENGERS, RIGHT TOPALMVIEW DRIVE PICKUP PASSENGERS, RIGHT TO PANDORA STREET TO PHOENIX TAXI RANK NO.86 IN PHOENIX HIGHWAY, PICK UP PASSENGERS, LEFT TO LONGCROFT, RIGHT TO PANDORA STREET TO PHOENIX TAXI RANK NO.86 IN PHOENIX HAZA.			
12.7	FROM PHOENIX HIGHWAY PICK RUDMORE DRIV PASSENGERS, L PICK UP PASSEI HANNAFORD DF	UP PASSENGERS, LEFT TO STANMORE DRIVE PICK UP PAS E PICK UP PASSENGERS, LEFT TO FORESTHAVEN DRIVE PI LEFT TO JG CHAMPION PICK UP PASSENGERS, LEFT TO CAN NGERS, LEFT TO CANEHAVEN DRIVE PICK UP PASSENGERS	SÉNGEF CK UP F NEHAVE 5, LEFT 1	TO PARTHENON PICK UP PASSENGERS, RIGHT TO PHOENIX IS, LEFT TO GROVE END DRIVE PICK UP PASSENGERS, LEFT TO PASSENGERS, RIGHT TO VIEWHAVEN DRIVE PICK UP N DRIVE PICK UP PASSENGERS, LEFT TO FOREST HAVEN DRIVE TO FOREST HAVEN DRIVE PICK UP PASSENGERS, RIGHT TO PASSENGERS, LEFT TO LONGCROFT, RIGHT TO PANDORA ROAD

		transport Department: Transport Province of KwaZulu-Nata	al	GAZETTE LGKZNG18-2020-DEC REGION: ALL
12.8	KZPRERC2759741 - PHOENIX TO VERULAM FROM PHOENIX PLAZA TAXI RANK NO.86 TOPHOENIX HIGHWAY PCIK UP PASSENGER, TO RANK NO.103 PICK UP PASSENGERS, RIGHT TO WHITEHOUSE PICK UP POINT, PICK UP PASSENGERS CONTINUE TO MT EDGECOMBE PICK UP POINT PICK UP PASSENGERS CONTINUE ON R103, LEFT TO M27 (JABU NGCOBO DRIVE) INTO IRELAND STREET VERULAM AND RETURN ON THE SAME ROUTE. PHOENIX TO VERULAM (ALTERNATIVE ROUTE) FROM PHOENIX TAXI RANK NO.86 PICK UP PASSENGERS LEFT TO PEGASUS STREET PICK UP PASSENGERS LEFT TO PHOENIX HIGHWAY PCIK UP PASSENGERS RIGHT TO INDUSTRIAL PARK PICK UP PASSENGERS, RIGHT TO FERNHAM DRIVE PICK UP PASSENGERS, LEFT TO LENHAM DRIVE PICK UP PASSENGERS, LEFT TO JG CHAMPION DRIVE PICK UP PASSENGERS, RIGHT TO R102 (GOPALAL HURBANS) RIGHT TO M27, LEFT RO IRELNAD STREET TAXI RANK IN VERULAM.			
12.9	KZPRERC2759790 - PHOENIX TO MT EDGECOMBE FROM PHOENIX TAXI RANK NO.86 IN PHOENIX PLAZA PICK UP PASSENGERS LEFT TO PANDORA STREET PICK UP PASSENGERS LEFT TO PARTHENON PICK UP PASSENGERS RIGHT TO PHOENIX HIGHWAY PICK UP PASSENGERS RIGHT TO R102, LEFT TO SIPHOSETHU ROAD, LEFT TO FLANDERS DRIVE TO FLANDERS MALL IN MT. EDGECOMBE AND RETURN TO PHOENIX PLAZA TAXI RANK NO.86 IN PHOENIX PLAZA ON THE SAME ROUTE.			
12.10	FROM PHOENIX PARTHENON PIO FLANDERS DRIV STREET, LEFT T RANK 39 IN DUR FROM BRAMFISI RANK 57 IN DUR	X UP PASSENGERS, RIGHT TOPHOE E, INTO M41, RIGHT INTO BRAMFISH O A B XUMA STREET INTO RANK NO. BAN HER ROAD LEFT TO GREY STREET LI BAN VERERE AVENUE RIGHT TO MARKET	N PICK UP PASSENGERS, LEFT TO PANDORA STRE INIX HIGHWAY PICK UP PASSENGERS, RIGHT TO R ER ROAD, LEFT TO SOLDIERS WAY LEFT TO DENN 79 IN DURBAN. EFT TO PRINCE EDWARD STREET TO RANK NO.39 ROAD RIGHT TO JOHANNES NKOSI STREET TO RA	1102, LEFT TO SIPHOSETHÜ ROAD, LEFT TO IS HURLEY STREET, LEFT TO INGCUCE IN DURBAN AND RETURN TO PHOENIX.

FROM BRAMFISHER ROAD INTO DAVID WEBSTER STREET RIGHT TO JULIUS NYERERE AVENUE, RIGHT TO MARKET ROAD TAXI RANKNO.250 AND RETURN TO PHOENIX.

		transport Department: Transport Province of KwaZulu-Natal		GAZETTE LGKZNG18-2020-DEC REGION: ALL	
	Anna line ations Maria				
1) 3)	Applicant: SW H ID NO. 72122054		2) 4)	Gazette Number: LGKZNG18-2020-DEC Applicant Address: 145 POSCOM 27 B MONS ROAD BELLAIR 4094	
5)	Existing Licence ID NO. NOT APP	e Holder: NOT APPLICABLE PLICABLE	6)	Existing Licence Holder Address: NOT APPLICABLE	
7)	Type of applicat	tion: NEW OPERATING LICENCE	8)	Operating Licence Number: NOTAVAILABLE	
9)	Vehicle Type: M	IINIBUS	10)	1 X 15 (SEATED) + 0 (STANDING)	
11)	Region: DURBA	N WEST			
12.1	USING THE SAM N3 FREEWAY TO ROAD AND TUR RETURN FROM PROCEED ALON	OWARDS DURBAN, DRIVE ALONG N3 AND TURN LEFT INT N LEFT INTO LANCERS ROAD THEN RIGHT INTO WILLS R4 RANK 107 ALONG WARWICK AVENUE AND TURN LEFT IN	O BEREA F OAD AND L TO CANNOI	N INTO RICHMOND ROAD (M1), RIGHT TURN INTO AN ON RAMP TO IOAD NORTH, RIGHT INTO BOTANIC GARDENS, LEFT INTO BEREA EFT INTO WARWICK AVENUE AND PARK IN RANK NO.107. NGATE ROAD, RIGHT JOINING AN ON RAMP INTO N3 FREEWAY. ND DRIVE BACK TO THE STARTING POINT USING THE SAME	
12.2		0049305 - CHARTER SERVICE ERVICES FROM TSHELIMNYAMA TAXI RANK TO POINTS V	VITHIN KW	AZULU-NATAL AND RETURN.	
12.3	 44. CHARTER SERVICES FROM TSHELIMNYAMA TAXI RANK TO POINTS WITHIN KWAZULU-NATAL AND RETURN. 2206F12206F100049306 - CONDITIONS: NB. ALL PASSENGERS WILL BE PICKED UP AND DROPPED OF IN AREAS DESIGNATED BY ETHEKWINI MUNICIPALITY FOR SUCH PURPOSES. NO PICK UP OF PASSENGERS WILL BE EFFECTED IN AREAS WHICH DO NOT FALL UNDER THE JURISDICTION OF THE ASSOCIATION SAVE PASSENGERS WHO ARE BEING CONVEYED DIRECTLY TO THE STARTING POINT. PASSENGERS MYHO ARE BEING CONVEYED DIRECTLY TO THE STARTING POINT. PASSENGERS MYHO ARE DEIX UP AND SET DOWN ONLY AT DESIGANTED TAXI RANK OR TAXI STOPS, WHICH SHALL EXCLUDE BUS STOPS. ENTRY OR RANKING ON PRIVATE PROPERTY IS NOT PERMITTED WITHOUT THE WRITTEN PERMISSION OF THE LANDLORD, A COPY OF WHICH MUST BE SUPPLIED TO THE BOARD. WITHOUT HAVING ENTERED INTO AN AGREEMENT WITH OTHER OPERATORS ON A COMMON ROUTE, AS CONTEMPLATED BY SECTION 88(2) (B) C ACT 22 OF 2000, THE PICKING UP OR SETTING OF PASSENGERS ON SUCH ROUTE IS NOT PERMITTED. A COPY OF SUCH AGREMNET MUST BE SUPPLIED TO THE BOARD. AT RANKS, WHETHER ON-STREET OR OFF-STREET, ONLY THE TAXIS THAT CAN BE ACCOMODATED IN THE DEMARCATED AREA MAY OCCUPY TH RANK. EXCESS VEHICLES MUST HOLD ELSEWHERE. RANK PERMITS OR LETTERS OF AUTHORITY MUST BE PRODUCED IN RESPECT OF ALL RANKS IN MUNICIPAL AREAS, IN PARTICULAR MAJOR TOWNS AND CITIES AND IN PARTICULAR MAJOR TOWNS AND CITIES AND IN PARTICULAR MAJOR TOWNS AND CITIES AND IN PARTICULAR INTER-PROVINCIAL DESTINATIONS. THE ALLOCATION OF ANY ROUTE OR PORTION OF A ROUTE IS SUBJECT TO THE CONDITION THAT IT HAS BEEN APPROVED AND ALLOCATED IN GOOD FAITH AND THAT SUCH ROUTE WILL BE INVALID SHOULD IT TRANSPIRE THAT THE ROUTE OR PORTION THEREOF WILL, OR HAS CAUSED CONFLICT DUE TO IT HAVING BEEN APPROVED AND ALLOCATED IN BERTURNED TO THE BOARD FOR CORRECTION. THE ALLOCATION OF ANY ROUTE WILL BE INVALID SHOULD IT TRANSPIRE THAT THE ROUTE OR PORTION THEREOF WILL, OR HAS CAUSED CONFLICT DUE TO IT HAVING BEEN AP				
12.4	FROM TSHELIM LEFT AGAIN INT	O AUBREY ROAD. LEFT INTO GILLITS ROAD AND THEN LE ANFIELD ROAD AND RIGHT AGAIN INTO RICHMOND ROAI	EFT INTO W	LONG RICHMOND ROAD M1 TURN LEFT INTO SWANFIELD ROAD, IESTMEAD TAXI STOP AND RETURN ALONG GILLITS ROAD, TURN VE BACKWARDS TO THE STARTING POINT USING THE FORWARD	
12.5	ROUTE IN REVERSE. 2206R12206RK00049302 - TSHELIMNYAMA TO PINETOWN FORWARD ROUTE:FROM TSHELIMNYAMA TAXI RANK TURN LEFT INTO ABBOT FRANCIS ROAD, THEN LEFT INTO RICHMOND ROAD (M1). DRIVE ALONG AND THEN TURN LEFT INTO ALEXANDER ROAD AND LEFT INTO ALBERT ROAD. RIGHT TURN INTO WESTMEAD ROAD AND LEFT INTO EMMAUS ROAD. DRIVE ALONG THE RESIDENTIAL AREA AT EMMAUS TO A DESIGNATED PICK-UP POINT/ DROP-OFF POINT AND PROCEED ALONG EMMAUS ROAD, TURN RIGHT INTO WESTMEAD ROAD, THEN LEFT INTO RICHMOND ROAD BECOMING OLD MAIN ROAD (M31). TURN RIGHT INTO ANDERSON TREET AND PROCEED TO ANDERSON TAXI RANK IN PINETOWN RETURN ROUTE BACK TO THE STARTING POINT AT TSHELIMNYAMA: FROM ANDERSON TAXI RANK TURN LEFT INTO ANDERSON STREET AND LEFT INTO OLD MAIN ROAD (M31) BECOMING RICHMOND ROAD, DRIVE BACKWARDS TO ALL DROP-OFF POINTS USING THE FORWARD ROUTE IN REVERSE				
12.6	PASSENGERS, I	LEFT TO UMHLATHUZANA ROAD, LEFT TO ABOTT FRANC	IS, PICK UP	CK UP PASSENGERS, RIGHT TO NKAZIMULO ROAD, PICK UP PASSENGERS, LEFT TO M13, TURN LEFT TO PIONEER ROAD, SET TO OLD MAIN ROAD (R103), TURN RIGHT TO HILLCREST TAXI RANK.	
12.7	PASSENGERS, I N3, OFF RAMP 1	LEFT TO UMHLATHUZANA ROAD, LEFT TO ABOTT FRANSI TO M7, TO ST. JOHN AVENUE, TURN LEFT TO M32 (SHEPS	S, PICK UP	CK UP PASSENGERS, RIGHT TO NKAZIMULO ROAD, PICK UP PASSENGERS, LEFT TO M1 (RICHMOND ROAD), TURN RIGHT TO D) BECOMES, QASHANA KHUZWAYO, RIGHT TO ESCOM ROAD, ON THE SAME ROUTE TO TSHELIMNYAMA.	
12.8	LEFT TO CHELSEA AVENUE, INTO NEW GERMAN SHOPPING CENTRE AND RETURN ON THE SAME ROUTE TO TSHELIMNYAMA. KZPRERC2709908 - FROM TSHELIMNYAMA TAXI RANK TO UMHLATHUZANA ROAD, PICK UP PASSENGERS, RIGHT TO NKAZIMULO ROAD, PICK UP PASSENGERS, LEFT TO UMHLATHUZANA ROAD, LEFT TO ABOTT FRANSIS, PICK UP PASSENGERS, RIGHT TO NKAZIMULO ROAD, PICK UP RIGHT TO R.K. KHAN CIRCLE INTO R.K. KHAN HOSPITAL AND RETURN ON THE SAME ROUTE TO TSHELIMNYAMA. ALTERNATIVE FROM TSHELIMNYAMA TAXI RANK TO UHLATHUZANA ROAD, PICK UP PASSENGERS, RIGHT TO NKAZIMULO ROAD, PICK UP PASSENGERS, LEFT TO UMHLATHUZANA ROAD, LEFT TO ABOTT FRANSIS, PICK UP PASSENGERS, RIGHT TO NI, LEFT TO HANS DETTMAN (M34), RIGHT TO KLAARWATER ROAD, SET DOWN PASSENGERS, LEFT TO WINGEN ROAD, RETURN ON WINGEN ROAD AT GLEN RIDGE PRIMARY SCHOOL, SET DOWN PASSENGERS LEFT TO KLAARWATER ROAD, TURN RIGHT TO GRANADA STREET, INTO CROSSMOOR STREET, LEFT TO MOORCROSS STREET, JOIN R.K. KHAN CIRCLE TO R.K. KHAN HOSPITAL AND RETURN THE SAME ROUTE TO TSHELIMNYAMA.				

CONTINUES ON PAGE 130 - PART 2

This gazette is also available free online at www.gpwonline.co.za



KwaZulu-Natal Province KwaZulu-Natal Provinsie Isifundazwe saKwaZulu-Natali

Provincial Gazette • Provinsiale Koerant • Igazethi Yesifundazwe


(Registered at the post office as a newspaper) • (As 'n nuusblad by die poskantoor geregistreer) (Irejistiwee njengephephandaba eposihhovisi)

PIETERMARITZBURG

Vol. 15

14 JANUARY 2021 14 JANUARIE 2021 14 KUMASINGANA 2021 No. 2249

PART 2 OF 2



q

		transport Department: Transport Province of KwaZulu-Natal		GAZETTE LGKZNG18-2020-DEC REGION: ALL
	Application Nur	nber: APP0126417		Gazette Number: LGKZNG18-2020-DEC
1) 3)	Applicant: SW F	(WEYAMA	2) 4)	Applicant Address: 145 POSCOM 27 B MONS ROAD BELLAIR 4094
5)	Existing Licenc ID NO. NOT APP	e Holder: NOT APPLICABLE PLICABLE	6)	Existing Licence Holder Address: NOT APPLICABLE
7)	Type of applica	tion: NEW OPERATING LICENCE	8)	Operating Licence Number: NOTAVAILABLE
9)	Vehicle Type: M		-, 10)	1 X 14 (SEATED) + 0 (STANDING)
11)	Region: DURBA	N WEST	,	
12.1	USING THE SAM N3 FREEWAY TO ROAD AND TUR RETURN FROM PROCEED ALON FORWARD ROU	DWARDS DURBAN, DRIVE ALONG N3 AND TURN LEFT INTO N LEFT INTO LANCERS ROAD THEN RIGHT INTO WILLS RC RANK 107 ALONG WARWICK AVENUE AND TURN LEFT INT IG AND TURN LEFT ON AN OFF RAMP INTO RICHMOND RC TE IN REVERSE.	D BEREA F DAD AND L O CANNO	N INTO RICHMOND ROAD (M1), RIGHT TURN INTO AN ON RAMP TO IOAD NORTH, RIGHT INTO BOTANIC GARDENS, LEFT INTO BEREA EFT INTO WARWICK AVENUE AND PARK IN RANK NO.107. NGATE ROAD, RIGHT JOINING AN ON RAMP INTO NS FREEWAY. ND DRIVE BACK TO THE STARTING POINT USING THE SAME
12.2		0049305 - CHARTER SERVICE		
12.3		ERVICES FROM TSHELIMNYAMA TAXI RANK TO POINTS W	ITHIN KW	AZULU-NATAL AND RETURN.
12.4	 32206R12206R100049306 - CONDITIONS: 1.NB. ALL PASSENGERS WILL BE PICKED UP AND DROPPED OF IN AREAS DESIGNATED BY ETHEKWINI MUNICIPALITY FOR SUCH PURPOSES. 2.NO PICK UP OF PASSENGERS WILL BE EFFECTED IN AREAS WHICH DO NOT FALL UNDER THE JURISDICTION OF THE ASSOCIATION SAVE PASSENGERS WHO ARE BEING CONVEYED DIRECTLY TO THE STARTING POINT. 3).PASSENGERS MAY BE PICK UP AND SET DOWN ONLY AT DESIGANTED TAXI RANK OR TAXI STOPS, WHICH SHALL EXCLUDE BUS STOPS. 4).ENTRY OR RANKING ON PRIVATE PROPERTY IS NOT PERMITTED WITHOUT THE WRITTEN PERMISSION OF THE LANDLORD, A COPY OF WHICH MUST BE SUPPLIED TO THE BOARD. 5).WITHOUT HAVING ENTERED INTO AN AGREEMENT WITH OTHER OPERATORS ON A COMMON ROUTE, AS CONTEMPLATED BY SECTION 88(2) (B) OI ACT 22 OF 2000, THE PICKING UP OR SETTING OF PASSENGERS ON SUCH ROUTE IS NOT PERMITTED. A COPY OF SUCH AGREMNET MUST BE SUPPLIED TO THE BOARD. 6).AT RANKS, WHETHER ON-STREET OR OFF-STREET, ONLY THE TAXIS THAT CAN BE ACCOMODATED IN THE DEMARCATED AREA MAY OCCUPY THE RANK. EXCESS VEHICLES MUST HOLD ELSEWHERE. 7.RANK PERMITS OR LETTERS OF AUTHORITY MUST BE PRODUCED IN RESPECT OF ALL RANKS IN MUNICIPAL AREAS, IN PARTICULAR MAJOR TOWNS AND CITIES AND IN PARTICULAR INTER-PROVINCIAL DESTINATIONS. 8.THE ALLOCATION OF ANY ROUTE OR PORTION OF A ROUTE IS SUBJECT TO THE CONDITION THAT IT HAS BEEN APPROVED AND ALLOCATED IN GOOD FAITH AND THAT SUCH ROUTE WILL BE INVALID SHOULD IT TRANSPIRE THAT THE ROUTE OR PORTION THEREOF WILL, OR HAS CAUSED CONFLICT DUE TO ITH BOARD OR AS A RESULT OF AN ERROR. IN SUCH INSTANCE THE OPERATING LICENCE MUST BE RETURNED TO THE BOARD FOR CORRECTION. 9.THE VEHICLE MUST BE COVERED BY MOTOR VEHICLE INSURANCE AS WELL AS PERSONAL LIABILITY INSURANCE 			
12.4	FROM TSHELIM LEFT AGAIN INT	O AUBREY ROAD. LEFT INTO GILLITS ROAD AND THEN LE ANFIELD ROAD AND RIGHT AGAIN INTO RICHMOND ROAD	FT INTO W	LONG RICHMOND ROAD M1 TURN LEFT INTO SWANFIELD ROAD, JESTMEAD TAXI STOP AND RETURN ALONG GILLITS ROAD, TURN VE BACKWARDS TO THE STARTING POINT USING THE FORWARD
12.5				
12.6	PASSENGERS,	LEFT TO UMHLATHUZANA ROAD, LEFT TO ABOTT FRANCIS	S, PICK UP	CK UP PASSENGERS, RIGHT TO NKAZIMULO ROAD, PICK UP PASSENGERS, LEFT TO M13, TURN LEFT TO PIONEER ROAD, SET TO OLD MAIN ROAD (R103), TURN RIGHT TO HILLCREST TAXI RANK.
12.7	PASSENGERS, I N3, OFF RAMP 1	LEFT TO UMHLATHUZANA ROAD, LEFT TO ABOTT FRANSIS	S, PICK UP FONE ROA	CK UP PASSENGERS, RIGHT TO NKAZIMULO ROAD, PICK UP PASSENGERS, LEFT TO M1 (RICHMOND ROAD), TURN RIGHT TO D) BECOMES, QASHANA KHUZWAYO, RIGHT TO ESCOM ROAD, ON THE SAME ROUTE TO TSHELIMNYAMA.
12.8	PASSENGERS, I RIGHT TO R.K. I ALTERNATIVE FROM TSHELIM UMHLATHUZAN ROAD, SET DOV LEFT TO KLAAR	LEFT TO UMHLATHUZANA ROAD, LEFT TO ABOTT FRANSIS (HAN CIRCLE INTO R.K. KHAN HOSPITAL AND RETURN ON NYAMA TAXI RANK TO UHLATHUZANA ROAD, PICK UP PAS A ROAD, LEFT TO ABOTT FRANSIS, PICK UP PASSENGERS VN PASSENGERS, LEFT TO WINGEN ROAD, RETURN ON W	5, PICK ÚP THE SAM SENGERS 5, RIGHT T VINGEN RC CROSSMO	S, RIGHT TO NKAZIMULO ROAD, PICK UP PASSENGERS, LEFT TO O M1, LEFT TO HANS DETTMAN (M34), RIGHT TO KLAARWATER JAD AT GLEN RIDGE PRIMARY SCHOOL, SET DOWN PASSENGERS, OR STREET, LEFT TO MOORCROSS STREET, JOIN R.K. KHAN

		transport Department: Transport Province of KwaZulu-Natal		GAZETTE LGKZNG18-2020-DEC REGION: ALL	
	SAULE SAUL				
1) 3)	Applicant: SW k ID NO. 72122054		2) 4)	Gazette Number: LGKZNG18-2020-DEC Applicant Address: 145 POSCOM 27 B MONS ROAD BELLAIR 4094	
5)	Existing Licence ID NO. NOT APP	e Holder: NOT APPLICABLE PLICABLE	6)	Existing Licence Holder Address: NOT APPLICABLE	
7)	Type of applicat	tion: NEW OPERATING LICENCE	8)	Operating Licence Number: NOTAVAILABLE	
9)	Vehicle Type: M	IINIBUS	10)	1 X 15 (SEATED) + 0 (STANDING)	
11)	Region: DURBA	N WEST			
12.1	USING THE SAM N3 FREEWAY TO ROAD AND TUR RETURN FROM PROCEED ALON FORWARD ROU	DWARDS DURBAN, DRIVE ALONG N3 AND TURN LEFT INTO I N LEFT INTO LANCERS ROAD THEN RIGHT INTO WILLS ROA RANK 107 ALONG WARWICK AVENUE AND TURN LEFT INTO IG AND TURN LEFT ON AN OFF RAMP INTO RICHMOND ROA TE IN REVERSE.	BEREA R D AND L CANNOI	N INTO RICHMOND ROAD (M1), RIGHT TURN INTO AN ON RAMP TO OAD NORTH, RIGHT INTO BOTANIC GARDENS, LEFT INTO BEREA EFT INTO WARWICK AVENUE AND PARK IN RANK NO.107. NGATE ROAD, RIGHT JOINING AN ON RAMP INTO N3 FREEWAY. ND DRIVE BACK TO THE STARTING POINT USING THE SAME	
12.2		0049305 - CHARTER SERVICE			
12.3		ERVICES FROM TSHELIMNYAMA TAXI RANK TO POINTS WIT		AZOLO-NATAL AND RETORN.	
12.4	 3206R12206R100049306 - CONDITIONS: 1.NB. ALL PASSENGERS WILL BE PICKED UP AND DROPPED OF IN AREAS DESIGNATED BY ETHEKWINI MUNICIPALITY FOR SUCH PURPOSES. 2.NO PICK UP OF PASSENGERS WILL BE EFFECTED IN AREAS WHICH DO NOT FALL UNDER THE JURISDICTION OF THE ASSOCIATION SAVE PASSENGERS WHO ARE BEING CONVEYED DIRECTLY TO THE STARTING POINT. 3).PASSENGERS MAY BE PICK UP AND SET DOWN ONLY AT DESIGANTED TAXI RANK OR TAXI STOPS, WHICH SHALL EXCLUDE BUS STOPS. 4).ENTRY OR RANKING ON PRIVATE PROPERTY IS NOT PERMITTED WITHOUT THE WRITTEN PERMISSION OF THE LANDLORD, A COPY OF WHICH MUST BE SUPPLIED TO THE BOARD. 5).WITHOUT HAVING ENTERED INTO AN AGREEMENT WITH OTHER OPERATORS ON A COMMON ROUTE, AS CONTEMPLATED BY SECTION 88(2) (B) C ACT 22 OF 2000, THE PICKING UP OR SETTING OF PASSENGERS ON SUCH ROUTE IS NOT PERMITTED. A COPY OF SUCH AGREMNET MUST BE SUPPLIED TO THE BOARD. 6).AT RANKS, WHETHER ON-STREET OR OFF-STREET, ONLY THE TAXIS THAT CAN BE ACCOMODATED IN THE DEMARCATED AREA MAY OCCUPY TH RANK. EXCESS VEHICLES MUST HOLD ELSEWHERE. 7.RANK PERMITS OR LETTERS OF AUTHORITY MUST BE PRODUCED IN RESPECT OF ALL RANKS IN MUNICIPAL AREAS, IN PARTICULAR MAJOR TOWNS AND CITIES AND IN PARTICULAR INTER-PROVINCIAL DESTINATIONS. 8.THE ALLOCATION OF ANY ROUTE OR PORTION OF A ROUTE IS SUBJECT TO THE CONDITION THAT IT HAS BEEN APPROVED AND ALLOCATED IN GOOD FAITH AND THAT SUCH ROUTE WILL BE INVALID SHOULD IT TRANSPIRE THAT THE ROUTE OR PORTION THEREOF WILL, OR HAS CAUSED CONFLICT DUE TO IT HAVING BEEN APPROVED BASED ON INCORRECT OR FALSE INFORMATION SUPPLIED TO THE BOARD OR AS A RESULT OF AN ERROR. IN SUCH INSTANCE THE OPERATING LICENCE MUST BE RETURNED TO THE BOARD FOR CORRECTION. 9.THE VEHICLE MUST BE COVERED BY MOTOR VEHICLE INSURANCE AS WELL AS PERSONAL LIABILITY INSURANCE 				
	LEFT AGAIN INT	O AUBREY ROAD. LEFT INTO GILLITS ROAD AND THEN LEFT ANFIELD ROAD AND RIGHT AGAIN INTO RICHMOND ROAD (I	INTO W	ONG RICHMOND ROAD M1 TURN LEFT INTO SWANFIELD ROAD, ESTMEAD TAXI STOP AND RETURN ALONG GILLITS ROAD, TURN /E BACKWARDS TO THE STARTING POINT USING THE FORWARD	
12.5	2206R12206RK00049302 - TSHELIMNYAMA TO PINETOWN FORWARD ROUTE:FROM TSHELIMNYAMA TAXI RANK TURN LEFT INTO ABBOT FRANCIS ROAD, THEN LEFT INTO RICHMOND ROAD (M1). DRIVE ALONG AND THEN TURN LEFT INTO ALEXANDER ROAD AND LEFT INTO ALBERT ROAD. RIGHT TURN INTO WESTMEAD ROAD AND LEFT INTO EMMAUS ROAD. DRIVE ALONG THE RESIDENTIAL AREA AT EMMAUS TO A DESIGNATED PICK-UP POINT/ DROP-OFF POINT AND PROCEED ALONG EMMAUS ROAD, TURN RIGHT INTO WESTMEAD ROAD, THEN LEFT INTO RICHMOND ROAD BECOMING OLD MAIN ROAD (M31). TURN RIGHT INTO ANDERSON STREET AND PROCEED TO ANDERSON TAXI RANK IN PINETOWN RETURN ROUTE BACK TO THE STARTING POINT AT TSHELIMNYAMA: FROM ANDERSON TAXI RANK TURN LEFT INTO ANDERSON STREET AND LEFT INTO OLD MAIN ROAD (M31) BECOMING RICHMOND ROAD, DRIVE BACKWARDS TO ALL DROP-OFF POINTS USING THE FORWARD ROUTE IN REVERSE.				
12.6	PASSENGERS, I		PICK UP	CK UP PASSENGERS, RIGHT TO NKAZIMULO ROAD, PICK UP PASSENGERS, LEFT TO M13, TURN LEFT TO PIONEER ROAD, SET FO OLD MAIN ROAD (R103), TURN RIGHT TO HILLCREST TAXI RANK.	
12.7	PASSENGERS, I N3, OFF RAMP T	LEFT TO UMHLATHUZANA ROAD, LEFT TO ABOTT FRANSIS, TO M7, TO ST. JOHN AVENUE, TURN LEFT TO M32 (SHEPSTO	PICK UP		
12.8	N3, OFF RAMP TO M7, TO ST. JOHN AVENUE, TURN LEFT TO M32 (SHEPSTONE ROAD) BECOMES, QASHANA KHUZWAYO, RIGHT TO ESCOM ROAD, LEFT TO CHELSEA AVENUE, INTO NEW GERMAN SHOPPING CENTRE AND RETURN ON THE SAME ROUTE TO TSHELIMNYAMA. KZPRERC2709908 - FROM TSHELIMNYAMA TAXI RANK TO UMHLATHUZANA ROAD, PICK UP PASSENGERS, RIGHT TO NKAZIMULO ROAD, PICK UP PASSENGERS, LEFT TO UMHLATHUZANA ROAD, LEFT TO ABOTT FRANSIS, PICK UP PASSENGERS, RIGHT TO NKAZIMULO ROAD, PICK UP RIGHT TO R.K. KHAN CIRCLE INTO R.K. KHAN HOSPITAL AND RETURN ON THE SAME ROUTE TO TSHELIMNYAMA. ALTERNATIVE FROM TSHELIMNYAMA TAXI RANK TO UHLATHUZANA ROAD, PICK UP PASSENGERS, RIGHT TO NKAZIMULO ROAD, PICK UP PASSENGERS, LEFT TO UMHLATHUZANA ROAD, LEFT TO ABOTT FRANSIS, PICK UP PASSENGERS, RIGHT TO NKAZIMULO ROAD, PICK UP PASSENGERS, LEFT TO UMHLATHUZANA ROAD, LEFT TO ABOTT FRANSIS, PICK UP PASSENGERS, RIGHT TO NKAZIMULO ROAD, PICK UP PASSENGERS, LEFT TO UMHLATHUZANA ROAD, LEFT TO MINGEN ROAD, PICK UP PASSENGERS, RIGHT TO MAS DETTMAN (M34), RIGHT TO KLAARWATER ROAD, SET DOWN PASSENGERS, LEFT TO WINGEN ROAD, RETURN ON WINGEN ROAD AT GLEN RIDGE PRIMARY SCHOOL, SET DOWN PASSENGERS, LEFT TO KLAARWATER ROAD, TURN RIGHT TO GRANADA STREET, INTO CROSSMOOR STREET, LEFT TO MOORCROSS STREET, JOIN R.K. KHAN CIRCLE TO R.K. KHAN HOSPITAL AND RETURN THE SAME ROUTE TO TSHELIMNYAMA.				

		transport		GAZETTE
- Sh		Department: Transport		LGKZNG18-2020-DEC
~	STATEMENTE SAUTE	Province of KwaZulu-Natal		REGION: ALL
1)	Application Nur	nber: APP0126419	2)	Gazette Number: LGKZNG18-2020-DEC
3)	Applicant: CS N ID NO. 5209095 Association: DA		4)	Applicant Address: 595 MILKWAY ROAD MPOLA PHASE 3 PINETOWN 3610
5)	 Existing Licence Holder: NOT APPLICABLE ID NO. NOT APPLICABLE 		6)	Existing Licence Holder Address: NOT APPLICABLE
7)	Type of application	tion: NEW OPERATING LICENCE	8)	Operating Licence Number: 352155
9)	Vehicle Type: N	IINIBUS	10)	1 X 15 (SEATED) + 0 (STANDING)
11)	Region: DURBA	N WEST		
12.1	196RCN8500T67	76 - DASSENHOEK TO RK KHAN HOSPITAL		
		HOEK TAXI RANK LEFT TO MILKY WAY ROAD, STRAIGHT TO I ROAD,RIGHT INTO WIGGIN WALK, RIGHT TO SHALLCROSS RO		
12.2		0047939 - DASSENHOEK TO DURBAN	- ,	
	FROM DASSENHOEK TAXI RANK INTO MILKY WAY, PROCEED STRAIGHT AND TURN LEFT INTO OLD RICHMOND ROAD M1 WHICH BECOMES RICHMOND ROAD, TURN RIGHT ONTO THE N3 FREE WAY RAMP TOWARDS DURBAN, PROCEED ALONG OLD DUTCH ROAD WHICH BECOMES ALICE STREET THEN RIGHT INTO MARKET ROAD AND RIGHT AGAIN INTO SERVICE ROAD THEN PROCEED TO UNIVERSITY AVENUE RANK NO.98			N, PROCEED ALONG OLD DUTCH ROAD WHICH BECOMES ALICE
	FROM RANK NO.98 UNIVERSITY AVENUE TURN RIGHT INTO LANCERS ROAD AND RIGHT INTO ALIWAL ROAD THEN INTO CANON GATE ROAD AND PROCEED ONTO THE N3 FREE WAY RAMP, PROCEED ALONG N3 FREE WAY AND TURN LEFT INTO RICHMOND ROAD M1 WHICH BECOMES OLD RICHMOND ROAD, TURN RIGHT ONTO MILKY WAY THEN THE REST IS THE SAME AS FORWARD ROUTE.			
12.3	1. PASSENGERS	00048583 - CONDITIONS: S MAY BE PICKED UP AND/OR SET DOWN ONLY AT DESIGNA TRIP TO DURBAN, NO PASSENGERS MAY BE PICKED UP EN		XI RANKS OR TAXI STOPS, WHICH EXCLUDE BUS STOPS. E FROM ENTERING N3, UNTIL REACHING UNIVERSITY AVENUE
	4. ENTRY OR RA	LIED TO THE BOARD.	JT THE	WRITTEN PERMISSION OF THE LANDLORD, A COPY OF WHICH
	ACT 22 OF 2000 BE SUPPLIED T	, THE PICKING UP OR SETTING DOWN OF PASSENGERS ON O THE BOARD.	SUCH F	I A COMMON ROUTE AS CONTEMPLATED BY SECTION 88(2)(B) OF OUTE IS NOT PERMITTED. A COPY OF SUCH AGREEMENT MUST
		HETHER ON-STREET OR OFF-STREET, ONLY THE TAXIS THATES VEHICLES MUST HOLD ELSEWHERE.	AT CAN	BE ACCOMMODATED IN THE DEMARCATED AREA MAY OCCUPY
12.4	2206NB2206NB0	00048584 - CHARTER SERVICE		
		HOEK TO POINT WITHIN PROVINCE OF KZN ONLY.NO PICKIN		
12.5	2206NB2206R40	0047940 - DASSENHOEK TO WESTMEAD VIA MARIANRIDGE,	KTT, NF	A AND SURPRISE FARM.
		NHOEK TAXI RANK PROCEED ALONG MULKY AND TURN LEF AD, LEFT INTO AUBREY ROAD THEN LEFT INTO GILITS ROAD		
		IEAD TAXI STOP TURN RIGHT INTO SWANFIELD ROAD, RIGH EED TO DASSENHOEK.	T INTO I	RICHMOND ROAD, WHICH BECOMES M1, TURN RIGHT INTO MILKY
12.6	2206NB2206RK0	00047938 - DASSENHOEK TO PINETOWN VIA GERMANY.		
	RICHMOND ROA	HOEK TAXI RANK TURN LEFT INTO MILKY WAY, PROCEED AN AD THEN TURN LEFT INTO GLENUEGIE ROAD, TURN RIGHT II DAD, RIGHT INTO ESCOMBE ROAD AND LEFT INTO CHELSEA	NTO LAI	JTH AND THEN LEFT INTO CROMPTON STREET, TURN LEFT INTO
	RETURN:			
	SHEPSTONE RC		HT INTO	ENUE AND THEN RIGHT INTO ESCOMBE ROAD, LEFT INTO OLD MAIN ROAD THEN LEFT INTO ANDERSON STREET TAXI D ROAD M1 THEN THE REST IS THE SAME AS FORWARD ROUTE.

		transport Department: Transport Province of KwaZulu-Natal		GAZETTE LGKZNG18-2020-DEC REGION: ALL	
1)	Application Num	nber: APP0126427	2)	Gazette Number: LGKZNG18-2020-DEC	
3)	Applicant: SP BI ID NO. 74010254 Association: MA		4)	Applicant Address: PO BOX 9 ULUNDI 3838	
	Existing Licence ID NO. 94042052	Holder: MNE MSEZANE 86086	6)	Existing Licence Holder Address: P O BOX 484 MAHLABATHINI 3865	
7)	Type of applicat	ion: NORMAL TRANSFER	8)	Operating Licence Number: LGKZN0803001452	
9)	Vehicle Type: M	INIBUS	10)	1 X 15 (SEATED) + 0 (STANDING)	
11)	Region: ZULULA	ND			
12.1	2206YH2206YH0	0051917 - CHARTER SERVICE			
	FROM MAHLABA	THINI ULUNDI TAXI RANK TO POINTS WITHIN KZN PROVINC	E ONLY.	NO PICKING UP OR SETTING DOWN OF PASSENGERS.	
12.2	2206YH21004R10	0051909 - ULUNDI TO DURBAN			
	FROM ULUNDI PLAZA TAXI RANK JOIN PRINCESS MAGOGO ROAD AND JOIN R66, PROCEED LEFT ALONG R66 UNTIL JOINING DOKODWENI RAM PLAZ STRAIGHT INTO N3. PROCEED ALONG N3 UNTIL DURBAN, TURN LEFT INTO ALICE STREET AND OFF-LOAD, TURN RIGHT UMNGENI ROAD (R102) AND TURN RIGHT INTO OSBORNE TAXI RANK (DURBAN STATION) OFF-LOAD AND LOAD, PROCEED WITH STAMFORT HILL ROAD AND TURN RIGHT INTO ARGYLE STREET (M4) NORTH COAST, TURN LEFT INTO UMHLANGA RIDGE INTO N2 NORTH OR PROCEED WITH M4 NORTH AND JOIN N2 NORTH AT BALLITO JUNCTION. RETURN TO ULUNDI PLAZA TAXI RANK USING THE SAME ROUTE.				
12.3	2206YH2207XJ10	0051905 - ULUNDI TO EMPANGENI			
	BIYELA STREET	LAZA TAXI RANK JOIN PRINCESS MAGOGO ROAD AND PRO TO OK TAXI RANK, OFFLOADING AND LOADING , REJOIN R3 IK USING THE SAME ROUTE.	CEED TO 4 TO MA	O KIND DINIZULU HIGHWAY (R66) AND JOIN R34 AND TURN INTO AXWELL OLD TAXI RANK LOAD AND OFF-LOAD. RETURN TO ULUNDI	
12.4	2206YH2206Y410	0051906 - ULUNDI TO MELMOTH			
	MELMOTH, TURI	N LEFT INTO VICTORIA STREET INTO MELMOTH TAXI RANK.		O KIND DINIZULU HIGHWAY (R66) AND JOIN R34, TURN LEFT TO IN TO ULUNDI PLAZA TAXI RANK USING THE SAME ROUTE.	
12.5	FROM ULUNDI P	1051907 - ULUNDI TO VRYHEID LAZA TAXI RANK JOIN PRINCESS MAGOGO ROAD AND PRO	CEED T	O KIND DINIZULU HIGHWAY (R66). TURN LEFT INTO R34 AND	
				HEID PLAZA TAXI RANK, OFF-LOAD AND LOAD. PROCEED TO URN TO ULUNDI PLAZA TAXI RANK USING THE SAME ROUTE.	
12.6	2206YH22076I10	051908 - ULUNDI TO NONGOMA			
	TO NONGOMA, C	OFF-LOAD AND LOAD. RETURN TO ULUNDI PLAZA TAXI RAN	CEED TO	O KIND DINIZULU HIGHWAY, TURN RIGHT INTO R66 AND PROCEED G THE SAME ROUTE.	
12.7	2206YH2209QU1	0051910 - ULUNDI TO MANDINI			
		LAZA TAXI RANK JOIN PRINCESS MAGOGO ROAD AND JOIN FURN RIGHT INTO MANDINI ROAD AND PROCEED TO MANDI		ROCEED UNTIL JOINING R102 AND TURN RIGHT PASSING A TAXI RANK. RETURN TO ULUNDI PLAZA TAXI RANK USING THE	
12.8	2206YH11008Z10	0051912 - ULUNDI TO JOHANNESBURG			
	FROM ULUNDI PLAZA TAXI RANK JOIN PRINCESS MAGOGO ROAD AND JOIN R66 SOUTH, PROCEED AND JOIN R34 NORTH, JOIN N11 NORTH TO R23 PASSING VOLKRUST AND JOIN N3 NORTH AND TURN LEFT INTO VOSLOORUS TAXI RANK, OFFLOAD AND REJOIN N3 NORTH. JOIN M1 NORTH INTO M2 EAST TURNING INTO RISSIK STREET PROCEED AND TURN RIGHT INTO DEVILLIERS STREET AND TURN LEFT INTO WANDERERS STREET, PARK CITY TAXI RANK, OFF-LOAD AND LOAD. RETURN TO ULUNDI PLAZA TAXI RANK USING THE SAME ROUTE.				
12.9	2206YH2207EP10	0051913 - ULUNDI TO NKANDLA			
	FROM ULUNDI PLAZA TAXI RANK JOIN PRINCESS MAGOGO ROAD AND JOIN R66 SOUTH AND JOIN R68 NORTH. TURN LEFT INTO NKANDLA ROAD AND PROCEED TO NKANDLA TAXI RANK, OFF-LOAD AND LOAD. RETURN TO ULUNDI PLAZA TAXI RANK USING THE SAME ROUTE.				
12.10	2206YH2206YH0	0051915 - ULUNDI TO NQUTHU VIA BABANANGO			
				OUTH AND JOIN R68 TO BABANANGO, OFF-LOAD AT BABANANGO RETURN BACK TO ULUNDI PLAZA TAXI RANK USING THE SAME	

		transport Department: Transport Province of KwaZulu-Natal		GAZETTE LGKZNG18-2020-DEC REGION: ALL
1)	Application Nun	nber: APP0126432	2)	Gazette Number: LGKZNG18-2020-DEC
3)	Applicant: SN M ID NO. 83082759 Association: NC	18083	4)	Applicant Address: P.O BOX 14178 MADADENI 2951
5)	Existing Licence ID NO. NOT APP	Holder: NOT APPLICABLE	6)	Existing Licence Holder Address: NOT APPLICABLE
7)	Type of applicat	ion: NEW OPERATING LICENCE	8)	Operating Licence Number: NOTAVAILABLE
9)	Vehicle Type: O	THER	10)	1 X 0 (SEATED)
11)	Region: UTHUK	ELA		
12.1	N7924 SECTION STARTING AT H MADADENI SEC ROAD PASS U S HOUSE E8913 SI LEARNERS, PRO PICK UP ONE LE MADADENI PICK PROCEED TO H SECTION 5 MAD ROAD DRIVE KH	FION 4 PICK ONE LEARNER, PASS TWO HOUSES AND AVE SUPERMARKET AT SECTION 5 TURN RIGHT, TUR ECTION 5 MADADENI PICK UP ONE LEARNER, JOIN LC CCEED TO HOUSE E7680 SECTION 5 MADADENI PICK I ARNER, PASS FEW HOUSES PICK UP ONE LEARNER ONE LEARNER. TURN LEFT TO JOIN SPHIWE NYANDA DUSE E8570 SECTION 5 MADADENI PICK ONE LEARNE ADENI FROM THERE JOIN SPHIWE NYANDA ROAD PA	PICK ONE LEA IN LEFT PICK O DCAL ROAD DR UP TWO LEARN AT HOUSE E78 A ROAD, DRIVE ER, PROCEED (SS AMAJUBA F	A ROAD JOIN LOCAL ROAD, TURN RIGHT TO HOUSE D6686 RNER HOUSE D6690 MADADENI SECTION 4. GO BACK TO LOCAL INE LEARNER AT HOUSE E9256 MADADENI SECTION 5 DRIVE TO IVE STRAIGHT TO HOUSE E7592 SECTION 5 MADADENI PICK UP 2 NERS, PASS ONE STREET DRIVE TO E7769 SECTION 5, MADADENI 05 SECTION 5 MADADENI PROCEED TO HOUSE E7824 SECTION 5 STRAIGHT TO E10102 SECTION 5 MADADENI PICK ONE LEARNER, DN THE SAME STREET TO PICK ONE LEARNER AT HOUSE E8530 FET COLLEGE, TURN RIGHT PASSING SPAR MALL JOINING MD 2 IN GATE. IN THE AFTERNOON US THE SAME ROUTE IN REVERSE

	Depa Trans	nsport rtment: port nce of KwaZulu-Natal		GAZETTE LGKZNG18-2020-DEC REGION: ALL	
1)	Application Number: AF	P0126439	2)	Gazette Number: LGKZNG18-2020-DEC	
3)	Applicant: S MOODLEY ID NO. 7605120188080 Association: NORTHER	N SUBURBS TAXI ASSOCIATION	4)	Applicant Address: 7 STERCULIA CRESCENT MOUNTAIN RISE 3201	
5)	Existing Licence Holder ID NO. 7206275206080	: D MOODLEY	6)	Existing Licence Holder Address: 7 STERCURA CRESENT MOUNTAIN RISE KWA-ZULU NATAL 3201	
7)	Type of application: NO	RMAL TRANSFER	8)	Operating Licence Number: LGKZN0403001685	
9)	Vehicle Type: MINIBUS		10)	1 X 15 (SEATED) + 0 (STANDING)	
11)	Region: UMGUNGUNDL	OVU			
12.1	22068T22068T00053108 -	NORTHDALE NO.6 - KHAN ROAD TO FREEDO	M SQUARE TE	ERMINAL	
	FROM: REGINA / SPRING	VALE – IN REGINA (KPR0030) TO FREEDOM SC	QUARE TERMI	NAL NO2-OFF CHURCH (KPC0001).	
	FROM: REGINA, KHAN, CHOTA MOTALA (OLD GREYTOWN), BHAMBATHA (GREYTOWN), CHURCH.				
	OUTBOUND: FROM FREEDOM SQUARE TERMINAL NO2 -OFF CHURCH (KPC0001) TO MARS/PLUTO (KPR0016).				
	FROM: OLD MARKET, LANGALIBALELE LONGMARKET), MURPHY, CHURCH, BHAMBATHA (GREYTOWN), CHOTA MOTALA (OLD GREYTOWN), KHAN, REGINA.				
	ALTRNATIVE ROUTINGS				
	OUTBOUND				
	A. CHURCH, NEW GREYT	OWN, ROAD, OLD GREYTOWN.			
	RESTRICTIONS				
	OHRTMANN ROAD FROM PERMITTED. SPECIAL ROUTES: AGNES AKBAR	MANNING AVENUE TO ECHO ROAD. ALONG T		I MANCHESTER ROAD TO OLD GREYTOWN ROAD, AND IN OF THE ROUTE, THE LOADING OF PASSENGERS IS NOT	
	ALLANDALE: KHAN – OLE AURORA BAIJOO: ALLANDALE – OL BOSHOP: CHURCH – LOO EAST: CHURCH –LOOP	LD GREYTOWN)P			
EAST: LONGMARKET – CHURCH FAILSWORTH FIRWOOD: KHAN – NEHRU KHAN: ALLANDALE – OLD GREYTOWN LONGMARKET: MURPH EAST					
	MAINNING: EAST - ORTHI MATTISON: HKAN OLD GI NAIDOO: KHAN – OLD GF NEWHOLME: AGNES – TA	MANN REYTOWN EYTOWN			
	REGINA; KHAN – KNOLL SHALE SPRINGVALE: KHAN – MA UNION.				

		transport		GAZETTE	
9		Department:		LGKZNG18-2020-DEC	
4		Transport Province of KwaZulu-Natal		REGION: ALL	
1)	Application Num	nber: APP0126440	2)	Gazette Number: LGKZNG18-2020-DEC	
3)	Applicant: SS G ID NO. 83082654 Association: FC		4)	Applicant Address: PO BOX23272 ISIPINGO 4125	
5)	Existing Licence ID NO. NOT APP	e Holder: NOT APPLICABLE PLICABLE	6)	Existing Licence Holder Address: NOT APPLICABLE	
7)	Type of applicat	tion: NEW OPERATING LICENCE	8)	Operating Licence Number: NOTAVAILABLE	
9)	Vehicle Type: M		10)	1 X 15 (SEATED) + 0 (STANDING)	
11)	Region: NINGIZ	MU 1			
12.1	2206PT21004R0	0051023 - FOLWENI TO DURBAN			
	STARTING POINT ON D994, PASSING DEPARTMENT OF AGRICULTURE, NJAPHA STORE, ZAMAKAHLE STORE, CHARLES SABLEO HIGH SCHOOL, NATHANIEN HP SCHOOL, TURN RIGHT R603, LEFT M35, LEFT OLD MAIN ROAD, INTO JEFFELS ROAD, INTO WILCOX ROAD, PASS TRADE CENTRE, RIGHT R102/PROSPECTO ROAD, LEFT N2, LEFT INTO M4, LEFT MOORE ROAD, RIGHT WARWICK AVENUE, INTO UNIVERSITY AVENUE AND PROCEED TO THE UNIVERSITY CAR PARK RANK.				
RETURN TRIP.					
	PARK STREET, I LEFT WILCOX R	ITY AVENUE, TURN RIGHT LANCERS ROAD, LEFT WILLS RO NTO M4 / INKOSI ALBERT LUTHULI HIGHWAY, LEFT N2, PAS OAD, INTO JEFFELS ROAD, RIGHT M35, PASSING MALUKAZ LEFT NDABEZITHA ROAD AND RANK AT FOLWENI TAXI RAN	S DURB	T SYRINGA ROAD, LEFT BEREA ROAD, INTO WEST STREET, RIGHT AN INTERNATIONAL AIRPORT, TURN RIGHT PROSPECTON ROAD, HIP, AFTER MBHOKODWENI BRIDGE, PICK AND DROP OFF	
12.2	2206PT2202JB00051019 - 2. FOLWENI TO JACOBS.				
	FROM FOLWENI TAXI RANK ON NDABEZITHA ROAD, PROCEED ALONG NDABEZITHA ROAD, TURN RIGHT M35, TURN LEFT TO OLD MAIN ROAD, INTO JEFFELS ROAD, INTO WILCOX ROAD, PASS TRADE CENTRE, TURN RIGHT TO PROSPECTON ROAD, TURN LEFT INTO N2, PASS DURBAN INTERNATIONAL AIRPORT, LEFT INTO INKOSI ALBERT LUTHULI HIGHWAY, TURN OFF MEREWENT, RIGHT DURANTA ROAD, TURN LEFT LANSDOWNE ROAD, RIGHT LERWICK ROAD, LEFT CHAMBERLAIN ROAD, LEFT BLUFF ROAD, TURN RIGHT BLAFOUR ROAD, PROCED STRAIGHT THEN TURN LEFT INTO TEAKWOOD ROAD, INTO JACOBS ROAD, TURN AROUND AT THE M4 INTERCHANGE, BACK ALONG BALFOUR ROAD, RIGHT INTO QUALITY STREET, LEFT M4 / INKOSI ALBERT LUTHULI HIGHWAY, LEFT N2, RIGHT PROSPECTON ROAD, LEFT OLD MAIN ROAD, RIGHT TO JADWAT STREET, INTO ISIPINGO TAXI RANK.				
12.3	2206PT2206MF0	0051020 - 3. FOLWENI TO PROSPECTON.			
	ROAD, TURN RIG	FROM AN APPROVED TAXI RANK IN FOLWENI, PROCEED ALONG NDABEZITHA ROAD, TURN RIGHT M35, PROCEED ALONG M35, LEFT INTO OLD MAIN ROAD, TURN RIGHT JEFFELS ROAD, INTO JOYNER ROAD, PASS TOYOTA COMPANY, TURN LEFT TO THE AVENUE EAST, TURN RIGHT PROSPECTON ROAD, LEFT OLD MAIN ROAD, RIGHT JADWAT STREET, TO AN APPROVED RANK AT ISIPINGO.			
12.4	FROM ISIPINGO PASSING MBHO POLICE STATIO	2206PT2209WC00051018 - FOLWENI TO ISIPINGO FROM ISIPINGO RANK ON JADWAT STREET, RIGHT OLD MAIN ROAD, TURN RIGHT TO M35, PROCEED TOWARDS MALUKAZI TOWNSHIP. AFTER PASSING MBHOKODWENI BRIDGE, DROPPING AND PICKING OF PASSENGERS GOING TO FOLWENI, PASSING EMATSHENI AMHLOPHE, NSIMBINI, POLICE STATION, NKONKA RESERVE, DODOZA RESERVE, FOLWENI GARAGE, FOLWENI POLICE STATION, TURN LEFT NDABEZITHA ROAD, INTO FOLWENI TAXI RANK AND RETURN BACK ON THE SAME ROUTE.			
12.5	2206PT2209WC0	00051021 - 4. FOLWENI TO WINKELSPRUIT.			
	ROAD, TURN RIG AMANZIMTOTI, V	GHT INTO KINGSWAY, OVER MBHOKODWENI BRIDGE, PASS	S ATHLO	LEFT OLD MAIN ROAD, TURN RIGHT JEFFELS ROAD, INTO JOYNER NE PARK, KINGSWAY HOSPITAL, PROCEED ALONG R102, PASS T TESTING CENTRE, ALONG R102, BECOMING KINGSWAY, INTO	
12.6	2206PT2209WC0	00051022 - 5. GOLOKODO RESERVE TO ISIPINGO			
	M35, PASSING A		INI POLI	RN RIGHT M35, PASSING MALUKAZI TOWNSHIP, PROCEED ALONG CE STATION, TURN LEFT GOLOKODO HIGHWAY, PASS GOLOKODO URCH, RETURN TO ISIPINGO RANK ON THE SAME ROUTE.	

		transport Department: Transport Province of KwaZulu-Natal		GAZETTE LGKZNG18-2020-DEC REGION: ALL
1)	Application Nun	nber: APP0126442	2)	Gazette Number: LGKZNG18-2020-DEC
3)	Applicant: MB N ID NO. 70120955 Association: MA		4)	Applicant Address: P O BOX 80 HARDING 4680
5)	Existing Licence ID NO. NOT APP	e Holder: NOT APPLICABLE LICABLE	6)	Existing Licence Holder Address: NOT APPLICABLE
7)	Type of applicat	ion: NEW OPERATING LICENCE	8)	Operating Licence Number: NOTAVAILABLE
9)	Vehicle Type: M	INIBUS	10)	1 X 15 (SEATED) + 0 (STANDING)
11)	Region: NINGIZI	MU 2		
12.1	FROM GLEBELA SOUTH COAST F MOORE ROAD, IN STREET LEFT IN RANK NO.99 ON 1.2.RETURN DUF UMBILO ROAD, IT TEHUIS (UMLAZI	ROAD,ALONG SOUTH COAST ROAD INTO EDWIN SWALE NTO WARWICK AVENUE RIGHT INTO ALICE STREET AND ITO LEOPOLD STREET,RIGHT INTO WARWICK AVENUE, MARKET(DURBAN). RBAN TO GLEBELANDS TAXI RANKFROM RANK NO.99 C NTO SARNIA ROAD,INTO EDWIN SWALES VC DRIVE,RIG I LODGE) TO DROP OFF PASSENGERS AND RETURN PI	es vc drive, d right into right into / n market r ht into sou roceeding	O TEHUIS (UMLAZI LODGE)AND RETURN TURNING LEFT INTO INTO SARNIA ROADINTO UMBILO ROAD,INTO GALE STREET,INTO O SOLDIERS WAY, RIGHT INTO PINE STREET,RIGHT INTO RUSSELL ALICE STREET,RIGHT INTO MARKET ROAD AND PROCEED TO OAD,ALONG MARKET ROAD,INTO WILLIAMS / SYDNEY ROAD INTO ITH COAST ROAD,INTO THE M30,PROCEED TURNING RIGHT INTO STRAIGHT INTO OLD SOUTH COAST ROAD AND PROCEED TO Y,INTO M30 OFF-RAMP AND PROCEED AS PER 1-2 ABOVE.
12.2	FROM: GLEBELA ROAD, RIGHT IN		T INTO LANS	ODGE)AND RETURN TURNING LEFT INTO SOUTH COAST DOWNE ROAD,RIGHT INTO LERWICK ROAD, INTO CHAMBERLAIN TURN TO GLEBELANDS TAXI RANK.
12.3	FROM GLEBELA (UMLAZI LODGE		AD AND ALO	ANDS TAXI RANK,ALONG SOUTH COAST ROAD,TO TEHUIS NG SOUTH COAST ROAD AND PROCEED TURNING AROUND AT O GLEBELANDS TAXI RANK.

		transport		GAZETTE
2		Department:		LGKZNG18-2020-DEC
4		Transport Province of KwaZulu-Natal		REGION: ALL
1)	Application Nur	nber: APP0126443	2)	Gazette Number: LGKZNG18-2020-DEC
3)	Applicant: SR M ID NO. 89052454	IBEJE	4)	Applicant Address: B1374 FOLWENI TOWNSHIP AREA UMBUMBULU 4105
5)	Existing Licence ID NO. NOT APP	e Holder: NOT APPLICABLE PLICABLE	6)	Existing Licence Holder Address: NOT APPLICABLE
7)	Type of applicat	ion: NEW OPERATING LICENCE	8)	Operating Licence Number: NOTAVAILABLE
9)	Vehicle Type: M	INIBUS	10)	1 X 15 (SEATED) + 0 (STANDING)
11)	Region: NINGIZ	MU 1		
12.1	2206PT21004R0	0051023 - FOLWENI TO DURBAN		
	NATHANIEN HP RIGHT R102/PR	SCHOOL, TURN RIGHT R603, LEFT M35, LEFT OLD MAIN RC	DAD, INTO	DRE, ZAMAKAHLE STORE, CHARLES SABLEO HIGH SCHOOL, D JEFFELS ROAD, INTO WILCOX ROAD, PASS TRADE CENTRE, IT WARWICK AVENUE, INTO UNIVERSITY AVENUE AND PROCEED
	RETURN TRIP.			
	PARK STREET, LEFT WILCOX R	NTO M4 / INKOSI ALBERT LUTHULI HIGHWAY, LEFT N2, PAS	SS DURB	T SYRINGA ROAD, LEFT BEREA ROAD, INTO WEST STREET, RIGHT AN INTERNATIONAL AIRPORT, TURN RIGHT PROSPECTON ROAD, HIP, AFTER MBHOKODWENI BRIDGE, PICK AND DROP OFF
12.2	2206PT2202JB00051019 - 2. FOLWENI TO JACOBS.			
	FROM FOLWENI TAXI RANK ON NDABEZITHA ROAD, PROCEED ALONG NDABEZITHA ROAD, TURN RIGHT M35, TURN LEFT TO OLD MAIN ROAD, INTO JEFFELS ROAD, INTO WILCOX ROAD, PASS TRADE CENTRE, TURN RIGHT TO PROSPECTON ROAD, TURN LEFT INTO N2, PASS DURBAN INTERNATIONAL AIRPORT, LEFT INTO INKOSI ALBERT LUTHULI HIGHWAY, TURN OFF MEREWENT, RIGHT DURANTA ROAD, TURN LEFT LANSDOWNE ROAD, RIGHT LEWICK ROAD, LEFT CHAMBERLAIN ROAD, LEFT BLUFF ROAD, TURN RIGHT BLAFOUR ROAD, PROCED STRAIGHT THEN TURN LEFT INTO TEAKWOOD ROAD, INTO JACOBS ROAD, TURN AROUND AT THE M4 INTERCHANGE, BACK ALONG BALFOUR ROAD, RIGHT TO JADWAT STREET, INTO ISIPINGO TAXI RANK.			
12.3	2206PT2206MF0	0051020 - 3. FOLWENI TO PROSPECTON.		
	ROAD, TURN RI	FROM AN APPROVED TAXI RANK IN FOLWENI, PROCEED ALONG NDABEZITHA ROAD, TURN RIGHT M35, PROCEED ALONG M35, LEFT INTO OLD MAIN ROAD, TURN RIGHT JEFFELS ROAD, INTO JOYNER ROAD, PASS TOYOTA COMPANY, TURN LEFT TO THE AVENUE EAST, TURN RIGHT PROSPECTON ROAD, LEFT OLD MAIN ROAD, RIGHT JADWAT STREET, TO AN APPROVED RANK AT ISIPINGO.		
12.4	FROM ISIPINGO PASSING MBHO POLICE STATIO	2206PT2209WC00051018 - FOLWENI TO ISIPINGO FROM ISIPINGO RANK ON JADWAT STREET, RIGHT OLD MAIN ROAD, TURN RIGHT TO M35, PROCEED TOWARDS MALUKAZI TOWNSHIP. AFTER PASSING MBHOKODWENI BRIDGE, DROPPING AND PICKING OF PASSENGERS GOING TO FOLWENI, PASSING EMATSHENI AMHLOPHE, NSIMBINI, POLICE STATION, NKONKA RESERVE, DODOZA RESERVE, FOLWENI GARAGE, FOLWENI POLICE STATION, TURN LEFT NDABEZITHA ROAD, INTO FOLWENI TAXI RANK AND RETURN BACK ON THE SAME ROUTE.		
12.5	2206PT2209WC0	00051021 - 4. FOLWENI TO WINKELSPRUIT.		
	ROAD, TURN RI AMANZIMTOTI,	GHT INTO KINGSWAY, OVER MBHOKODWENI BRIDGE, PAS	S ATHLO ELSPRUI	LEFT OLD MAIN ROAD, TURN RIGHT JEFFELS ROAD, INTO JOYNER NE PARK, KINGSWAY HOSPITAL, PROCEED ALONG R102, PASS T TESTING CENTRE, ALONG R102, BECOMING KINGSWAY, INTO
12.6	2206PT2209WC0	00051022 - 5. GOLOKODO RESERVE TO ISIPINGO		
	M35, PASSING A		BINI POLI	RN RIGHT M35, PASSING MALUKAZI TOWNSHIP, PROCEED ALONG CE STATION, TURN LEFT GOLOKODO HIGHWAY, PASS GOLOKODO URCH, RETURN TO ISIPINGO RANK ON THE SAME ROUTE.

		transport Department: Transport Province of KwaZulu-Natal		GAZETTE LGKZNG18-2020-DEC REGION: ALL
1)	Application Nun	nber: APP0126444	2)	Gazette Number: LGKZNG18-2020-DEC
3)	Applicant: MB N ID NO. 70120955 Association: MA		4)	Applicant Address: P O BOX 80 HARDING 4680
5)	Existing Licence ID NO. NOT APF	e Holder: NOT APPLICABLE PLICABLE	6)	Existing Licence Holder Address: NOT APPLICABLE
7)	Type of applicat	ion: NEW OPERATING LICENCE	8)	Operating Licence Number: NOTAVAILABLE
9)	Vehicle Type: M	INIBUS	10)	1 X 15 (SEATED) + 0 (STANDING)
11)	Region: NINGIZ	MU 2		
12.1	FROM GLEBELA SOUTH COAST F MOORE ROAD, IT STREET LEFT IN RANK NO.99 ON 1.2.RETURN DUI UMBILO ROAD, II TEHUIS (UMLAZ	ROAD,ALONG SOUTH COAST ROAD INTO EDWIN SWALE NTO WARWICK AVENUE RIGHT INTO ALICE STREET AND ITO LEOPOLD STREET,RIGHT INTO WARWICK AVENUE,I MARKET(DURBAN). RBAN TO GLEBELANDS TAXI RANKFROM RANK NO.99 O NTO SARNIA ROAD,INTO EDWIN SWALES VC DRIVE,RIG I LODGE) TO DROP OFF PASSENGERS AND RETURN PF	ES VC DRIVE, D RIGHT INTO RIGHT INTO M MARKET F HT INTO SOU ROCEEDING	D TEHUIS (UMLAZI LODGE)AND RETURN TURNING LEFT INTO INTO SARNIA ROADINTO UMBILO ROAD,INTO GALE STREET,INTO D SOLDIERS WAY,RIGHT INTO PINE STREET,RIGHT INTO RUSSELL ALICE STREET,RIGHT INTO MARKET ROAD AND PROCEED TO ROAD,ALONG MARKET ROAD,INTO WILLIAMS / SYDNEY ROAD INTO JTH COAST ROAD,INTO THE M30,PROCEED TURNING RIGHT INTO STRAIGHT INTO OLD SOUTH COAST ROAD AND PROCEED TO NY,INTO M30 OFF-RAMP AND PROCEED AS PER 1-2 ABOVE.
12.2	FROM: GLEBELA ROAD, RIGHT IN		T INTO LANS	ODGE)AND RETURN TURNING LEFT INTO SOUTH COAST DOWNE ROAD,RIGHT INTO LERWICK ROAD, INTO CHAMBERLAIN TURN TO GLEBELANDS TAXI RANK.
12.3	FROM GLEBELA (UMLAZI LODGE		AD AND ALOI	LANDS TAXI RANK,ALONG SOUTH COAST ROAD,TO TEHUIS NG SOUTH COAST ROAD AND PROCEED TURNING AROUND AT O GLEBELANDS TAXI RANK.

		transport		GAZETTE
9		Department:		LGKZNG18-2020-DEC
4	ALL DECEMBER OF ALL DECEMBER O	Transport Province of KwaZulu-Natal		REGION: ALL
1)	Application Nur	nber: APP0126445	2)	Gazette Number: LGKZNG18-2020-DEC
3)	Applicant: SR M ID NO. 89052454 Association: FC		4)	Applicant Address: B1374 FOLWENI TOWNSHIP ISIPINGO 4133
5)	Existing Licenc ID NO. NOT APP	e Holder: NOT APPLICABLE PLICABLE	6)	Existing Licence Holder Address: NOT APPLICABLE
7)	Type of applica	tion: NEW OPERATING LICENCE	8)	Operating Licence Number: NOTAVAILABLE
9)	Vehicle Type: N	IINIBUS	10)	1 X 14 (SEATED) + 0 (STANDING)
11)	Region: NINGIZ	MU 1		
12.1	2206PT21004R0	0051023 - FOLWENI TO DURBAN		
	NATHANIEN HP RIGHT R102/PR	SCHOOL, TURN RIGHT R603, LEFT M35, LEFT OLD MAIN F	ROAD, INTC	DRE, ZAMAKAHLE STORE, CHARLES SABLEO HIGH SCHOOL, D JEFFELS ROAD, INTO WILCOX ROAD, PASS TRADE CENTRE, IT WARWICK AVENUE, INTO UNIVERSITY AVENUE AND PROCEED
RETURN TRIP.				
	PARK STREET, LEFT WILCOX R	NTO M4 / INKOSI ALBERT LUTHULI HIGHWAY, LEFT N2, PA	ASS DURB	T SYRINGA ROAD, LEFT BEREA ROAD, INTO WEST STREET, RIGHT AN INTERNATIONAL AIRPORT, TURN RIGHT PROSPECTON ROAD, HIP, AFTER MBHOKODWENI BRIDGE, PICK AND DROP OFF
12.2	2206PT2202JB0	0051019 - 2. FOLWENI TO JACOBS.		
	FROM FOLWENI TAXI RANK ON NDABEZITHA ROAD, PROCEED ALONG NDABEZITHA ROAD, TURN RIGHT M35, TURN LEFT TO OLD MAIN ROAD, INTO JEFFELS ROAD, INTO WILCOX ROAD, PASS TRADE CENTRE, TURN RIGHT TO PROSPECTON ROAD, TURN LEFT INTO N2, PASS DURBAN INTERNATIONAL AIRPORT, LEFT INTO INKOSI ALBERT LUTHULI HIGHWAY, TURN OFF MEREWENT, RIGHT DURANTA ROAD, TURN LEFT LANSDOWNE ROAD, RIGHT LERWICK ROAD, LEFT CHAMBERLAIN ROAD, LEFT BLUFF ROAD, TURN RIGHT BLAFOUR ROAD, PROCEED STRAIGHT THEN TURN LEFT INTO TEAKWOOD ROAD, INTO JACOBS ROAD, TURN AROUND AT THE M4 INTERCHANGE, BACK ALONG BALFOUR ROAD, RIGHT INTO QUALITY STREET, LEFT M4 / INKOSI ALBERT LUTHULI HIGHWAY, LEFT N2, RIGHT PROSPECTON ROAD, LEFT OLD MAIN ROAD, RIGHT TO JADWAT STREET, INTO ISIPINGO TAXI RANK.			
12.3	2206PT2206MF0	0051020 - 3. FOLWENI TO PROSPECTON.		
	ROAD, TURN RI	FROM AN APPROVED TAXI RANK IN FOLWENI, PROCEED ALONG NDABEZITHA ROAD, TURN RIGHT M35, PROCEED ALONG M35, LEFT INTO OLD MAIN ROAD, TURN RIGHT JEFFELS ROAD, INTO JOYNER ROAD, PASS TOYOTA COMPANY, TURN LEFT TO THE AVENUE EAST, TURN RIGHT PROSPECTON ROAD, LEFT OLD MAIN ROAD, RIGHT JADWAT STREET, TO AN APPROVED RANK AT ISIPINGO.		
12.4	FROM ISIPINGO PASSING MBHO POLICE STATIO	2206PT2209WC00051018 - FOLWENI TO ISIPINGO FROM ISIPINGO RANK ON JADWAT STREET, RIGHT OLD MAIN ROAD, TURN RIGHT TO M35, PROCEED TOWARDS MALUKAZI TOWNSHIP. AFTER PASSING MBHOKODWENI BRIDGE, DROPPING AND PICKING OF PASSENGERS GOING TO FOLWENI, PASSING EMATSHENI AMHLOPHE, NSIMBINI, POLICE STATION, NKONKA RESERVE, DODOZA RESERVE, FOLWENI GARAGE, FOLWENI POLICE STATION, TURN LEFT NDABEZITHA ROAD, INTO FOLWENI TAXI RANK AND RETURN BACK ON THE SAME ROUTE.		
12.5	2206PT2209WC0	00051021 - 4. FOLWENI TO WINKELSPRUIT.		
	ROAD, TURN RI AMANZIMTOTI,	GHT INTO KINGSWAY, OVER MBHOKODWENI BRIDGE, PA	SS ATHLO	LEFT OLD MAIN ROAD, TURN RIGHT JEFFELS ROAD, INTO JOYNER NE PARK, KINGSWAY HOSPITAL, PROCEED ALONG R102, PASS T TESTING CENTRE, ALONG R102, BECOMING KINGSWAY, INTO
12.6	2206PT2209WC0	00051022 - 5. GOLOKODO RESERVE TO ISIPINGO		
	M35, PASSING A	MATSHE AMHLOPHE RESERVE, NKONKA RESERVE, NSI	MBINI POLI	RN RIGHT M35, PASSING MALUKAZI TOWNSHIP, PROCEED ALONG CE STATION, TURN LEFT GOLOKODO HIGHWAY, PASS GOLOKODO URCH, RETURN TO ISIPINGO RANK ON THE SAME ROUTE.

		transport		GAZETTE
1		Transport		LGKZNG18-2020-DEC
	ALSO BURNE SUCH	Province of KwaZulu-Natal		REGION: ALL
1)	Application Nun	nber: APP0126446	2)	Gazette Number: LGKZNG18-2020-DEC
3)	Applicant: SA G ID NO. 86121854 Association: FC		4)	Applicant Address: 40620 EMPHUSHENI RESERVE ISIPINGO 4110
5)		e Holder: NOT APPLICABLE	6)	Existing Licence Holder Address: NOT APPLICABLE
7)	Type of applicat	tion: NEW OPERATING LICENCE	8)	Operating Licence Number: NOTAVAILABLE
9)	Vehicle Type: M		10)	1 X 15 (SEATED) + 0 (STANDING)
11)	Region: NINGIZ			
12.1	2206PT21004R00051023 - FOLWENI TO DURBAN STARTING POINT ON D994, PASSING DEPARTMENT OF AGRICULTURE, NJAPHA STORE, ZAMAKAHLE STORE, CHARLES SABLEO HIGH SCHOOL, NATHANIEN HP SCHOOL, TURN RIGHT R603, LEFT M35, LEFT OLD MAIN ROAD, INTO JEFFELS ROAD, INTO WILCOX ROAD, PASS TRADE CENTRE, RIGHT R102/PROSPECTO ROAD, LEFT N2, LEFT INTO M4, LEFT MOORE ROAD, RIGHT WARWICK AVENUE, INTO UNIVERSITY AVENUE AND PROCEED TO THE UNIVERSITY CAR PARK RANK.			
	RETURN TRIP.			
	FROM UNIVERSITY AVENUE, TURN RIGHT LANCERS ROAD, LEFT WILLS ROAD, LEFT SYRINGA ROAD, LEFT BEREA ROAD, INTO WEST STREET, RIGHT PARK STREET, INTO M4 / INKOSI ALBERT LUTHULI HIGHWAY, LEFT N2, PASS DURBAN INTERNATIONAL AIRPORT, TURN RIGHT PROSPECTON ROAD, LEFT WILCOX ROAD, INTO JEFFELS ROAD, RIGHT M35, PASSING MALUKAZI TOWNSHIP, AFTER MBHOKODWENI BRIDGE, PICK AND DROP OFF PASSENGERS, LEFT NDABEZITHA ROAD AND RANK AT FOLWENI TAXI RANK.			
12.2	2206PT2202JB00	2206PT2202JB00051019 - 2. FOLWENI TO JACOBS.		
	FROM FOLWENI TAXI RANK ON NDABEZITHA ROAD, PROCEED ALONG NDABEZITHA ROAD, TURN RIGHT M35, TURN LEFT TO OLD MAIN ROAD, INTO JJEFFELS ROAD, INTO WILCOX ROAD, PASS TRADE CENTRE, TURN RIGHT TO PROSPECTON ROAD, TURN LEFT INTO N2, PASS DURBAN INTERNATIONAL AIRPORT, LEFT INTO INKOSI ALBERT LUTHULI HIGHWAY, TURN OFF MEREWENT, RIGHT DURANTA ROAD, TURN LEFT LANSDOWNE ROAD, RIGHT LERWICK ROAD, LEFT AMBERLAIN ROAD, LEFT BLUFF ROAD, TURN RIGHT BLAFOUR ROAD, PROCEED STRAIGHT THEN TURN LEFT INTO TEAKWOOD ROAD, INTO JACOBS ROAD, TURN AROUND AT THE M4 INTERCHANGE, BACK ALONG BALFOUR ROAD, RIGHT INTO QUALITY STREET, LEFT M4 / INKOSI ALBERT LUTHULI HIGHWAY, LEFT N2, RIGHT PROSPECTON ROAD, LEFT OLD MAIN ROAD, RIGHT TO JADWAT STREET, INTO ISIPINGO TAXI RANK.			
12.3	2206PT2206MF0	0051020 - 3. FOLWENI TO PROSPECTON.		
	FROM AN APPROVED TAXI RANK IN FOLWENI, PROCEED ALONG NDABEZITHA ROAD, TURN RIGHT M35, PROCEED ALONG M35, LEFT INTO OLD MAIN ROAD, TURN RIGHT JEFFELS ROAD, INTO JOYNER ROAD, PASS TOYOTA COMPANY, TURN LEFT TO THE AVENUE EAST, TURN RIGHT PROSPECTON ROAD, LEFT OLD MAIN ROAD, RIGHT JADWAT STREET, TO AN APPROVED RANK AT ISIPINGO.			
12.4	2206PT2209WC00051018 - FOLWENI TO ISIPINGO FROM ISIPINGO RANK ON JADWAT STREET, RIGHT OLD MAIN ROAD, TURN RIGHT TO M35, PROCEED TOWARDS MALUKAZI TOWNSHIP. AFTER PASSING MBHOKODWENI BRIDGE, DROPPING AND PICKING OF PASSENGERS GOING TO FOLWENI, PASSING EMATSHENI AMHLOPHE, NSIMBINI, POLICE STATION, NKONKA RESERVE, DODOZA RESERVE, FOLWENI GARAGE, FOLWENI POLICE STATION, TURN LEFT NDABEZITHA ROAD, INTO FOLWENI TAXI RANK AND RETURN BACK ON THE SAME ROUTE.			
12.5	2206PT2209WC0	00051021 - 4. FOLWENI TO WINKELSPRUIT.		
	FROM FOLWENI TAXI RANK, PROCEED ALONG NDABEZITHA ROAD, RIGHT TO M35, LEFT OLD MAIN ROAD, TURN RIGHT JEFFELS ROAD, INTO JOYNER ROAD, TURN RIGHT INTO KINGSWAY, OVER MBHOKODWENI BRIDGE, PASS ATHLONE PARK, KINGSWAY HOSPITAL, PROCEED ALONG R102, PASS AMANZIMTOTI, WARNER BEACH, DOONSIDE, TURN AROUND AT THE WINKELSPRUIT TESTING CENTRE, ALONG R102, BECOMING KINGSWAY, INTO PROSPECTON ROAD, LEFT OLD MAIN ROAD, RIGHT JADWAT STREET INTO RANK.			
12.6	2206PT2209WC0	00051022 - 5. GOLOKODO RESERVE TO ISIPINGO		
	FROM ISIPINGO TAXI RANK ON JADWAT STREET, TURN RIGHT OLD MAIN ROAD, TURN RIGHT M35, PASSING MALUKAZI TOWNSHIP, PROCEED ALONG M35, PASSING AMATSHE AMHLOPHE RESERVE, NKONKA RESERVE, NSIMBINI POLICE STATION, TURN LEFT GOLOKODO HIGHWAY, PASS GOLOKODO SCHOOL, TURN LEFT INTO ENHLE HIGH SCHOOL, TURN AROUND AT ANGLICAN CHURCH, RETURN TO ISIPINGO RANK ON THE SAME ROUTE.			

*		transport		CAZETTE
23		Department:		GAZETTE
2		Transport		LGKZNG18-2020-DEC
	STATISTICAL STATIS	Province of KwaZulu-Natal		REGION: ALL
1)	Application Nu	nber: APP0126447	2)	Gazette Number: LGKZNG18-2020-DEC
3)	Applicant: SV E ID NO. 7512166 Association: LA		4)	Applicant Address: 20 BYRON PLACE WESTVILLE BEVERLEY HILLS DURBAN KWA ZULU NATAL 3630
5)	Existing Licenc ID NO. NOT API	e Holder: NOT APPLICABLE PLICABLE	6)	Existing Licence Holder Address: NOT APPLICABLE
7)	Type of applica	tion: NEW OPERATING LICENCE	8)	Operating Licence Number: LGKZN1203000733
9)	Vehicle Type: N		10)	1 X 15 (SEATED) + 0 (STANDING)
11)	Region: NINGIZ	MU 2 0053719 - LAMONTVILLE TO DURBAN		
	 1.JOIN LUSHEZI ROAD, TURN LEFT HADEBE STREET MBHELE STREET. JOIN MHLONGO ROAD, TURN LEFTHULL ROAD, RIGHT KAULA ROAD, LEFT KULU STREET, GWALA STREET, RIGHT INTO HULL ROAD, INTO PENDLEBURY ROAD, INTO HIMALAYAS ROAD, TURN LEFT INTO THE ON-RAMP TO INKOSI ALBERT LUTHULI FREEWAY (M4), LEFT INTO MOORE ROAD OFF-RAMP, ALONG MOORE ROAD, RIGHT INTO WARWICK AVENUE AND PROCE TURNING RIGHT INTO TOMATO HALL TAXI RANK IN WARWICK AVENUE. 2 SAME AS ABOVE, WARWICK AVENUE, RIGHT INTO ALICE STREET, RIGHT INTO SOLDIERS WAY AND PROCEED TO SOLDIERS WAY TAXI RANK. ALTERNATIVE (1) (M4), RIGHT INTO WEST STREET, RIGHT INTO POINT ROAD, RIGHT INTO BAYTERRACE, RIGHT INTO SHEPSTONE STREET, LEFT INTO PINE STREET, RIGHT INTO POINT ROAD, RIGHT INTO BAYTERRACE, RIGHT INTO SHEPSTONE STREET, LEFT INTO PINE STREET, RIGHT INTO POINT ROAD, RIGHT INTO BAYTERRACE, RIGHT INTO SHEPSTONE STREET, LEFT INTO LEO STREET, RIGHT INTO POINT ROAD, RIGHT INTO BAYTERRACE, RIGHT INTO SUSSELL STREEL LEFT INTO LEOPOLD STREET, LEFT INTO MARKET ROAD, RIGHT INTO A SERVICE ROAD BEHIND ENGLISH MARKET AND PROCEED TO TOMATO HAT TAXI RANK IN WARWICK AVENUE. RESTRICTION: NO PICKING UP OF PASSENGERS ALONG WEST STREET. 3. SWINTON ROAD (S.J. SMITH HOSTEL) TO DURBAN FROM SWINTON ROAD RANK EITHER ACROSS TO LEICESTER ROAD, RIGHT GRIMSBY ROAD JOIN SOUTH COAST ROAD, OR RIGHT PENDLEBURY ROAD, LEFT TO SOUTH COAST ROAD, LEFT MANICA AVENUE, RIGHT ALICE STREET, RIGHT SOLDIERS WAY, TURN LEFT TO COMMERCIAL ROAD, RIGHT UMBILO ROAD, RIGHT BEREA ROAD, LEFT WARWICK AVENUE, RIGHT ALICE STREET, RIGHT SOLDIERS WAY, TURN LEFT TO COMMERCIAL ROAD, RIGHT INTO FILL STREET, AND PROCEED TO SOLDIERS WAY, TURN LEFT TO COMMERCIAL ROAD, RIGHT INTO WALNUT ROAD, RIGHT INTO FILL STREET, RIGHT INTO FILL STREET, RIGHT SOLDIERS WAY, TURN LEFT TO COMMERCIAL ROAD, RIGHT INTO WALNUT ROAD, RIGHT MONTELL TO FILL STREET, RIGHT INTO HULL ROAD AND TOLAS ROAD, LEFT TO MOATO HALL TAXI RANK (WARNEX AVENUE, WEST STREET, RIGHT INTO FILL STREET, RIGHT SOLDIERS WAY TAXI RANK (MA			NG MOORE ROAD, RIGHT INTO WARWICK AVENUE AND PROCEED DIDIERS WAY AND PROCEED TO SOLDIERS WAY TAXI RANK. T INTO BAYTERRACE, RIGHT INTO SHEPSTONE STREET, LEFT TAXI RANK. ALONG PINE STREET, RIGHT INTO RUSSELL STREET, OAD BEHIND ENGLISH MARKET AND PROCEED TO TOMATO HALL ALONG WEST STREET. EITHER ACROSS TO LEICESTER ROAD, RIGHT GRIMSBY ROAD TO T ROAD, LEFT M7, RIGHT SARNIA ROAD, RIGHT UMBILO ROAD, ERS WAY, TURN LEFT TO COMMERCIAL ROAD, RIGHT INTO EED TO SOLDIERS WAY TAXI RANK OR TOMATO HALL TAXI RANK ILLE TOMATO HALL TAXI RANK (WARWICK AVENUE) WEST ENT LUTHULU FREEWAY (M4), LEFT INTO HIMALAYAS ROAD, OFF-
12.2	 2202IW2202IU00053720 - LAMONTVILLE TO MEREBANK FROM LAMONTVILLE / GIJIMA / MATHEBULA ROAD, JOIN LUSHEZI ROAD, TURN LEFT INTO HADEBE STREET, RIGHT INTO MBHELE STREET AND JOIN ON MHLONGO ROAD, LEFT INTO HULL ROAD OR RIGHT INTO KAULA ROAD, LEFT INTO KULU STREET, LEFT INTO GWALA STREET, RIGHT INTO HULL ROAD AND INTO PENDLEBURY ROAD, TURN LEFT INTO CELCESTER ROAD, LEFT INTO CREWE ROAD, DROP OFF AND BACK TO LEICESTER ROAD, LEFT INTO COLLEBURY ROAD, TURN LEFT INTO CELCESTER ROAD, LEFT INTO CELCESTER, RIGHT INTO GRIMSBY ROAD, LEFT INTO GRIMSBY ROAD, LEFT INTO GRIMSBY ROAD, RIGHT INTO GRIMSBY ROAD, RIGHT INTO SOUTH COAST ROAD AND PROCEED TO AN APPROVED TAXI RANK ON SOUTH COAST ROAD. RETURN JOURNEY - DURBAN TO LAMONTVILLE TAMATO HALL TAXI RANK (WARWICK AVENUE) WEST STREET, RIGHT INTO WILLIAMS ROAD, LEFT INTO GRIMSBY ROAD, RIGHT INTO MOORE ROAD, INTO INKOSI ALBERT LUTHULI FREEWAY (M4), LEFT INTO HIMALAYAS ROAD, OFF RAMP, RIGHT INTO HIMALAYAS ROAD, INTO PENDLEBURY ROAD, INTO HULL ROAD AND PROCEED TO LAMONTVILLE OR IN REVERSE SOLDIERS WAY, RIGHT INTO PINE STREET, LEFT INTO BROAD STREET, RIGHT INTO SMITH STREET INTO INKOSI ALBERT LUTHULI FREEWAY (M4) FIELD STREET, LEFT INTO LEOPOLD STREET, LEFT INTO MARKET ROAD, INTO WILLIAMS ROAD, LEFT INTO MOORE ROAD, INTO INKOSI ALBERT LUTHULI FREEWAY (M4) 			
12.3	FROM SOLDIER (M4) FIELD STR LUTHULI (M4) LI	EET, LEFT INTO LEOPOLD STREET, LEFT INTO MARKET RO	DAD, INTO	IT INTO SMITH STREET INTO INKOSI ALBERT LUTHULI FREEWAY WILLIAMS ROAD, LEFT INTO MOORE ROAD INTO INKOSI ALBERT , PENDLEBURY ROAD INTO HULL ROAD AND PROCEED TO

		transport Department: Transport Province of KwaZulu-Natal		GAZETTE LGKZNG18-2020-DEC REGION: ALL
1)	Application Num	nber: APP0126448	2)	Gazette Number: LGKZNG18-2020-DEC
-,	Applicant: GS N ID NO. 75080957 Association: FR		4)	Applicant Address: PO BOX 19105 INCHANGA 3670
	Existing Licence ID NO. 68041854	e Holder: RS NXUMALO 17085	6)	Existing Licence Holder Address: P O BOX 20414 LYNFIELD KWAZULU NATAL 3213
7)	Type of applicat	ion: NORMAL TRANSFER	8)	Operating Licence Number: LGKZN1503000631
9)	Vehicle Type: M	INIBUS	10)	1 X 13 (SEATED) + 0 (STANDING)
11)	Region: DURBA	N WEST		
12.1	22068T22068T00049313 - FREDVILLE INCHANGA TO CATO RIDGE ABATTOIR FROM FREDVILLE TAXI RANK TURN RIGHT INTO P1-3/ R103 TURN RIGHT INTO P423/ EDDIE HAGAN DRIVE TOWARD CATO RIDGE ABATTOIR AND RANK AT THE ABATTOIR, RETURN ALONG THE SAME ROUTE TO FREDVILLE IN REVERSE.			
12.2	22068T22068T00	049314 - FREDVILLE INCHANGA TO PIETERMARITZBURG		
	FROM FREDVILLE TAXI RANK, TURN RIGHT INTO P1-3 / R103 PASS RADNOR CALTEX FILLING STATION, CATO RIDGE DROPPING PASSENGERS, RIGHT INTO N3, RIGHT INTO P418, RIGHT INTO P1-3, TURN AROUND AT CAMPERDOWN MAGISTRATE COURT PROCEED ALONG P1, REJOIN N3 AT UMLAAS ROAD TOWARDS PIETERMARITZBURG. FROM THE N3 TURN LEFT INTO OLD GREYTOWN ROAD/ CHURCH STREET, RIGHT INTO EAST STREET, LEFT INTO PIETERMARITZ STREET, RIGHT INTO PINE STREET, RIGHT INTO BERG STREET AND PROCEED TO THE TAXI RANK AT CORNER OF BERG AND RETIEF STREET AND RETURN INTO AND ALONG BERG STREET, RIGHT INTO EAST STREET, LEFT INTO OLD GREYTOWN ROAD, RIGHT INTO ON RAMP INTO AND ALONG THE N3 TOWARDS CAMPERDOWN AND FOLLOW THE FORWARD ROUTE IN REVERSE TO FREDVILLE.			
12.3	22068T2206NE10	0049316 - FREDVILLE INCHANGA TO HILLCREST		
	4.1.FROM FREDVILLE TAXI RANK, TURN RIGHT INTO P1-3M, LEFT INTO P245, LEFT INTO N3, LEFT INTO M13, LEFT INTO KASSIER ROAD DROPPING PASSENGERS, RIGHT INTO OLD MAIN ROAD (R103) TOWARDS HILLCREST, LEFT INTO INANDA ROAD (M33), RIGHT INTO HILLCREST TAXI RANK AN RETURN ALONG THE SAME ROUTE TO FREDVILLE IN REVERSE.			
		/ILLE TAXI RANK, TURN LEFT INTO P1-3 PROCEED ALONG P SENGERS LEFT INTO INANDA ROAD, RIGHT INTO HILLCREST		3 TOWARDS HILLCREST PASS DRUMMOND, BOTHA'S HILL ANK AND RETURN ALONG THE SAME ROUTE TO FREDVILLE IN
12.4	22068T2206RK10	0049317 - FREDVILLE INCHANGA TO PINETOWN		
	STORES, KLOOF			NTO N3, LEFT INTO M13, PASS EMBERTON GILLITS, MAYTIME ROAD, RIGHT INTO ANDERSON ROAD INTO ANDERSON ROAD TAXI
12.5	22068T21004R10	049318 - FREDVILLE INCHANGA TO DURBAN		
	FROM FREDVILLE TAXI RANK, TURN RIGHT INTO P1-3, TURN LEFT INTO P 245 LEFT INTO N3 AND PROCEED ALONG N3 TOWARDS DURBAN, PASS MARIANHILL TOLL PLAZA, LEFT INTO BEREA ROAD NORTH, DROPPING PASSENGERS, BECOMING OLD DUTCH ROAD, RIGHT INTO MARKET ROAD RIGHT INTO SERVICE ROAD BEHIND ENGLISH MARKET, JOIN UNIVERSITY AVENUE, RIGHT INTO LANCERS ROAD, LEFT INTO WILLS ROAD AND RANK AT APPROVED RANKS FOR WHICH RANK PERMITS HAVE BEEN ISSUED (500/289, 600/609) AND RETURN FROM WILLS ROAD, LEFT INTO LANCERS ROAD, LEFT INTO WARWICK AVENUE, LEFT INTO CANONGATE ROAD, RIGHT TO JOIN N3 AND DRIVE BACK AS PER THE FORWARD ROUTE IN REVERSE.			
12.6	22068T22065P10	049315 - FREDVILLE INCHANGA TO HAMMARSDALE		
		E TAXI RANK, TURN RIGHT INTO P1-3, TURN LEFT INTO P24. TURN LEFT INTO KELLY ROAD AND RANK OUTSIDE BEE GE		RIGHT INTO P385, PROCEED ALONG P385 TOWARDS RETURN ALONG THE SAME ROUTE TO FREDVILLE IN REVERSE.

		transport Department: Transport Province of KwaZulu-Natal		GAZETTE LGKZNG18-2020-DEC REGION: ALL
1)	Application Nur	nber: APP0126449	2)	Gazette Number: LGKZNG18-2020-DEC
3)	Applicant: B MA ID NO. 6512140	HADESEN	4)	Applicant Address: 101 CRESTVALE PLACE RYDALVALE PHOENIX 4068
5)	Existing Licenc ID NO. NOT APP	e Holder: NOT APPLICABLE PLICABLE	6)	Existing Licence Holder Address: NOT APPLICABLE
7)	Type of application	tion: NEW OPERATING LICENCE	8)	Operating Licence Number: 1262331
9)	Vehicle Type: M		0, 10)	1 X 9-16 (SEATED) + 0 (STANDING)
11)	Region: GREAT		,	
12.1	FROM PHOENIX PHOENIX HIGHN PASSENGERS, I UP PASSENGEF	VAY, PICK UP PASSENGERS, RIGHT TO LONG BURY LEFT TO FERNHAM DRIE, PICK UP PASSENGERS INT	ASSENGERS, LE , PICK UP PASSE O INDUSTRIAL F RS RIGHT TO PI	EFT TO LONGCROFT ROAD, PICK UP PASSENGERS, RIGHT TO INGERS, CROSS PHOENIX HIGHWAY TO LENHAM DRIVE PICK UP PARK DRIVE PICK UP PASSENGERS LEFT TO HUNSLET DRIVE PICK HOENIX HIGHWAY, PICK UP PASSENGERS TO HILLHEAD DRIVE
12.2	KZPRERC2759447 - INNER CIRCLE UNIT 1, 2, 3, 4, 7 AND 8 FROM PHOEMIX TAXI RANK NO.86, LEFT TO LONGCROFT PICK UP PASSENGERS, RIGHT TO PHOENIX HIGHWAY PICK UP PASSENGERS, RIGHT TO RIDGECRORT DRIVE PICK UP PASSENGERS, RIGHT TO LONGBURRY DRIVE PICK UP PASSENGERS, LEFT TO CROFTBURY DRIVE PICK UP PASSENGERS, LEFT TO EASTBURY DRIVE PICK UP PASSENGERS, RIGHT TO WHITE HOUSE SHOPPING CENTRE. FROM WHITE HOUSE SHOPPING CENTRE INTO R103 LEFT INTO PHOENIX HIGHWAY, LEFT TO GREENBURY DRIVE, LEFT TO DALEVIEW DRIVE, LEFT TO STONEBRIDGE DRIVE, LEFT TO RISEGATE DRIVE, LEFT TO STONEBRIDGE DRIVE AGAIN, RIGHT TO GREENBURY DRIVE, LEFT TO TOWER ROAD, LEFT TO CARDINAL ROAD, RIGHT TO STONEBRIDGE DRIVE, LEFT TO ACARA STREET, LEFT TO STONEBRIDGE DRIVE, LEFT TO PHOENIX HIGHWAY, RIGHT TO PHOENIX PLAZA TAXI RANK NO.86.			
12.3	KZPRERC2759496 - INNER CIRCLE UNIT 1, 2, 3, 4, 5, 6, 7, 8, 9, 10, 11, 12 AND 13 FROM PHOENIX TAXI RANK NO. 86 TO PANDORA ROAD, RIGHT TO LONGCROFT PICK UP PASSENGERS, RIGHT TO LONGBURY DRIVE PICK UP PASSENGERS, INTO LENHAM DRIVE PICK UP PASSENGERS, LEFT TO WHETSTONE DRIVE, PICK UP PASSENGERS, LEFT TO BROOKSTONE DRIVE PICK UP PASSENGERS AND RETURN AT THE CLINIC, PICK UP PASSENGERS, LEFT TO FERNHAM DRIVE PICK UP PASSENGERS, LEFT TO PHOENIX INDUTRIAL PARK PICK UP PASSENGERS RIGHT TO PHOENIX HIGHWAY PICK UP PASSENGERS LEFT TO CLAYFIELD DRIVE PICK UP PASSENGERS, LEFT TO CRANBROOK DRIVE PICK UP PASSENGERS, RIGHT TO ROCKFORD DRIVE, LEFT TO REDBURY DRIVE, LEFT TO RUSTON PLACE PICK UP PASSENGERS, LEFT TO PHOENIX HIGHWAY PICK UP PASSENGERS, RIGHT TO RIOX ON THE SAME ROUTE.			
12.4	KZPRERC2759545 - INNER CIRCLE UNTI 13, 14, 15 AND 16 FROM PHOENIX PLAZA TAXI RANK NO.86, RIGHT TO PANDORA STREET PICK UP PASSENGERS, RIGHT TO PHATHEON STREET PICK UP PASSENGERS, RIGHT TO J G CHAMPION DRIVE PICK UP PASSENGERS, RIGHT TO BRAISFORD AVENUE PICK UP PASSENGERS INTO TATFORD AVENUE PICK UP PASSENGERS, LEFT TO RUEFORD AVENUE PICK UP PASSENGERS, LEFT TO SUNFORD AVENUE PIC UP PASSENGERS, RIGHT TO LENHAM DRIVE PICK UP PASSENGERS, LEFT TO NORTHCROFT AVENUE PICK UP PASSENGERS, LEFT TO AVELEN CRESCENT PICK UP PASSENGERS, RIGHT TO LENHAM DRIVE PICK UP PASSENGERS, LEFT TO NORTHCROFT AVENUE PICK UP PASSENGERS LEFT TO AVELEN CRESCENT PICK UP PASSENGERS, RIGHT TO NEDLEN ROAD PICK UP PASSENGERS, RIGHT TO ESLEEN CRESCENT PICK UP PASSENGERS LEFT TO NORTHCROFT DRIVE PICK UP PASSENGERS, ELEFT TO WESTHAM DRIVE, PICK UP PASSENGERS RIGHT TO RUFFLEEN ROAD PICK UP PASSENGERS, RIGHT TO LENHAM DRIVE PICK UP PASSENGERS, LEFT TO WESTHAM DRIVE, PICK UP PASSENGERS RIGHT TO HEFLEEN ROAD PICK UP PASSENGERS, LEFT TO IVERHAM ROAD, PICK UP PASSENGERS RIGHT TO CHIPPENHAM ROAD PICK UP PASSENGERS RIGHT TO WESTHAM ROAD PICK UP PASSENGERS, AND TURN BACK AT KWAMAMBA STORES ON WESTHAM ROAD, PICK UP PASSENGERS LEFT TO HEXHAM ROAD, PICK UP PASSENGERS AND TURN BACK AT ELEFT TO WESTHAM ROAD, PICK UP PASSENGERS LEFT TO HEXHAM ROAD, PICK UP PASSENGERS RIGHT TO BROOKSFERN ROAD, PICK UP PASSENGERS RIGH TO TOTTENHAM PLACE, PICK UP PASSENGERS LEFT TO HEXHAM, LEFT TO TWICKENHAM PLACE PICK UP PASSENGERS LEFT TO HEXAM, LEFT TO WESTHAM ROAD PICK UP PASSENGERS LEFT TO HEXHAM ROAD, PICK UP PASSENGERS RIGHT TO JG CHAMPION DRIVE PICK UP PASSENGERS RIGH TO TOTTENHAM PLACE, PICK UP PASSENGERS LEFT TO HEXHAM NO.86.			
12.5	KZPRERC2759594 - PALM VIEW ROUTE INNER CIRCLE UNIT 20, 21, 23 AND 25 FROM PHOENIX PLAZA TAXI RANK NO.86 LEFT TO PERGUSUS ROAD PICK UP PASSENGERS, RIGHT TO PHOENIX HIGHWAY PICK UP PASSENGERS, LEFT TO HANNAFORD DRIVE PICK UP PASSENGERS, RIGHT TO CANEHAVEN DRIVE PICK UP PASSENGERS, RIGHT TO JG CHAMPION DRIVE PICK UP PASSENGERS, LEFT TO PALMVIEW DRIVE PICK UP PASSENGERS, RIGHT TO TRENANCE PARK DRIVE PICK UP PASSENGERS, LEFT TO CENTRAL PARK DRIVE PICK UP PASSENGERS LEFT TO PALMVIEW DRIVE DICK UP PASSENGERS RIGHT TO JG CHAMPION DRIVE PICK UP PASSENGERS, LEFT TO CANEHAVEN DRIVE PICK UP PASSENGERS, LEFT TO HANNAFORD DRIVE PICK UP PASSENGERS RIGHT TO JG CHAMPION DRIVE PICK UP PASSENGERS, LEFT TO PASSENGERS, LEFT TO PALMVIEW DRIVE DICK UP PASSENGERS RIGHT TO JG CHAMPION DRIVE PICK UP PASSENGERS, LEFT TO PASSENGERS, LEFT TO DALMVIEW DRIVE DRIVE PICK UP PASSENGERS RIGHT TO JG CHAMPION DRIVE PICK UP PASSENGERS, LEFT TO PASSENGERS, LEFT TO DALMVIEW DRIVE DRIVE PICK UP PASSENGERS RIGHT TO PASSENGERS RIGHT TO PHOENIX HIGHWAY PICK UP PASSENGERS, LEFT TO DALMVIEW DRIVE DRIVE PICK UP PASSENGERS RIGHT TO PASSENGERS RIGHT TO PHOENIX HIGHWAY PICK UP PASSENGERS, LEFT TO DALMVIEW DRIVE DRIVE PICK UP PASSENGERS RIGHT TO PASSENGERS RIGHT TO PHOENIX HIGHWAY PICK UP			
12.6	KZPRERC2759643 - TERRANCE MANOR ROUTE UNTI 15, 19, 20, 23 AND 24 FROM PHOENIX PLAZA RANK NO.86 PICK UP PASSENGERS, RIGHT TO PANDORA ROAD PICK UP PASSENGERS RIGHT TO PHARTHENON STREET PICK UP PASSENGERS RIGHT TO CHARTFORD DRIVE PICK UP PASSENGERS, RIGHT TO CHARTFORD DRIVE PICK UP PASSENGERS, LEFT TO SUNFORD DRIVE PICK UP PASSENGERS, RIGHT TO ALLENFORD DRIVE PICK UP PASSENGERS, LEFT TO DIPSIDE ROAD PICK UP PASSENGERS, LEFT TO HANNAFORD DRIVE PICK UP PASSENGERS, LEFT TO CANEHAVEN DRIVE PICK UP PASSENGERS, INTO BROOKDALE DRIVE PICK UP PASSENGERS , LEFT TO CARDHAM DRIVE PICK UP PASSENGERS, RIGHT TO CANEHAVEN DRIVE PICK UP PASSENGERS, RITO BROOKDALE DRIVE PICK UP PASSENGERS , LEFT TO CARDHAM DRIVE AND RETURN ON CARDHAM DRIVE TO JOIN CRESTBROOK DRIVE, LEFT TO PALMVIEW DRIVE PICK UP PASSENGERS , TO TENANCE PARK DRIVE PICK UP PASSENGERS, RIGHT TO CENTRAL PARK DRIVE PICK UP PASSENGERS, RIGHT TOPALMVIEW DRIVE PICK UP PASSENGERS, RIGHT TO CRESTBROOK DRIVE PICK UP PASSENGERS, LEFT TO BROOKDALE DRIVE PICK UP PASSENGERS TO CANEHAVEN DRIVE PICK UP PASSENGERS, RIGHT TO CHANNAFODD DRIVE PICK UP PASSENGERS, RIGHT TO PHOENIX HIGHWAY, PICK UP PASSENGERS, LEFT TO LONGCROFT. RIGHT TO PANDORA STREET TO PHOENIX XI RANK NO.86 IN PHOENIX HIGHWAY, PICK UP PASSENGERS, LEFT TO PHOENIX HIGHWAY, PICK UP PASSENGERS, LEFT TO DROOKDALE DRIVE PICK UP PASSENGERS, LEFT TO PICK UP PASSENGERS, RIGHT TO CHANDAR ATAL PARK XI RANK NO.86 IN PHOENIX PICK UP PASSENGERS, LEFT TO PICK UP PASSENGERS, RIGHT TO PANDORA STREET TO PHOENIX XI RANK NO.86 IN PHOENIX PICK UP PASSENGERS, LEFT TO PICK UP PASSENGERS, RIGHT TO PANDORA STREET TO PHOENIX PICK UP PASSENGERS, RIGHT TO PHOENIX PICK UP PASSENGERS, LEFT TO PICK UP PASSENGERS, RIGHT TO PANDORA STREET TO PHOENIX PICK UP PASSENGERS, RIGHT TO PHOENIX PICK UP PASSENGERS, LEFT TO PICK UP PASSENGERS, RIGHT TO PANDORA STREET TO PHOENIX PICK UP PASSENGERS, RIGHT TO PHOENIX PICK UP PASSENGERS, LEFT TO			
12.7	FROM PHOENIX HIGHWAY PICK RUDMORE DRIN PASSENGERS, I PICK UP PASSE HANNAFORD DF	UP PASSENGERS, LEFT TO STANMORE DRIVE PICK IE PICK UP PASSENGERS, LEFT TO FORESTHAVEN I LEFT TO JG CHAMPION PICK UP PASSENGERS, LEF NGERS, LEFT TO CANEHAVEN DRIVE PICK UP PASS	UP PASSENGEF DRIVE PICK UP F TO CANEHAVE ENGERS, LEFT	TO PARTHENON PICK UP PASSENGERS, RIGHT TO PHOENIX IS, LEFT TO GROVE END DRIVE PICK UP PASSENGERS, LEFT TO PASSENGERS, RIGHT TO VIEWHAVEN DRIVE PICK UP N DRIVE PICK UP PASSENGERS, LEFT TO FOREST HAVEN DRIVE TO FOREST HAVEN DRIVE PICK UP PASSENGERS, RIGHT TO PASSENGERS, LEFT TO LONGCROFT, RIGHT TO PANDORA ROAD

		transport Department: Transport Province of KwaZulu-Nata	al	GAZETTE LGKZNG18-2020-DEC REGION: ALL
12.8	FROM PHOENIX WHITEHOUSE P LEFT TO M27 (J/ PHOENIX TO VE FROM PHOENIX PASSENGERS R UP PASSENGERS STREET TAXI R/ RETURN ROUTE	ICK UP POINT, PICK UP PASSENGER IBU NGCOBO DRIVE) INTO IRELAND RULAM (ALTERNATIVE ROUTE) TAXI RANK NO.86 PICK UP PASSENG IGHT TO INDUSTRIAL PARK PICK UP S, LEFT TO JG CHAMPION DRIVE PIC NK IN VERULAM. STREET TAXI RANK IN VERULAM, IN	K HIGHWAY PCIK UP PASSENGER, TO RANK NO.11 S CONTINUE TO MT EDGECOMBE PICK UP POINT STREET VERULAM AND RETURN ON THE SAME R BERS LEFT TO PEGASUS STREET PICK UP PASSE PASSENGERS, RIGHT TO FERNHAM DRIVE PICK U K UP PASSENGERS, LEFT TO R102 (GOPALAL HU	PICK UP PASSENGERS CÓNTINUE ON R103, DUTE. NGERS LEFT TO PHOENIX HIGHWAY PCIK UP JP PASSENGERS, LEFT TO LENHAM DRIVE PICK RBANS) RIGHT TO M27, LEFT RO IRELNAD
12.9	FROM PHOENIX PARTHENON PIC	CK UP PASSENGERS RIGHT TO PHOE	A PICK UP PASSENGERS LEFT TO PANDORA STRE ENIX HIGHWAY PICK UP PASSENGERS RIGHT TO F COMBE AND RETURN TO PHOENIX PLAZA TAXI RA	R102, LEFT TO SIPHOSETHU ROAD, LEFT TO
12.10	FROM PHOENIX PARTHENON PIC FLANDERS DRIV STREET, LEFT T RANK 39 IN DUR FROM BRAMFISI RANK 57 IN DUR FROM JULIUS N' RANK 250 IN DU	CK UP PASSENGERS, RIGHT TOPHOE (E, INTO M41, RIGHT INTO BRAMFISH O A B XUMA STREET INTO BRAMFISH HER ROAD LEFT TO GREY STREET L BAN YERERE AVENUE RIGHT TO MARKET RBAN HER ROAD INTO DAVID WEBSTER ST	A PICK UP PASSENGERS, LEFT TO PANDORA STR ENIX HIGHWAY PICK UP PASSENGERS, RIGHT TO ER ROAD, LEFT TO SOLDIERS WAY LEFT TO DENI 79 IN DURBAN. EFT TO PRINCE EDWARD STREET TO RANK NO.39 ROAD RIGHT TO JOHANNES NKOSI STREET TO F REET RIGHT TO JULIUS NYERERE AVENUE, RIGH	R102, LEFT TO SIPHOSETHŮ ROAD, LEFT TO NIS HURLEY STREET, LEFT TO INGCUCE 9 IN DURBAN AND RETURN TO PHOENIX. RANK 57 IN DURBAN AND RETURN TO PHOENIX.

		transport		GAZETTE	
2		Department:			
4		Transport Province of KwaZulu-Natal		REGION: ALL	
1)	Application Nur	nber: APP0126450	2)	Gazette Number: LGKZNG18-2020-DEC	
3)	Applicant: ZN D ID NO. 80030458 Association: NC		4)	Applicant Address: PO BOX 1851 NONGOMA 3950	
5)	Existing Licence ID NO. 77042854	e Holder: MG ZULU 111088	6)	Existing Licence Holder Address: P O BOX 1851 NONGOMA 3950	
7)	Type of applicat	tion: NORMAL TRANSFER	8)	Operating Licence Number: LGKZN0803001337	
9) 11)	Vehicle Type: MINIBUS 10) 1 X 15 (SEATED) + 0 (STANDING) Region: ZULULAND 100 1 X 15 (SEATED) + 0 (STANDING)				
12.1	22076l2206YH10	050369 - FROM NONGOMA TO ULUNDI AND RETURN			
12.2	22076/2206WA10050370 - FROM NONGOMA TO MANDINI AND RETURN				
12.3	22076122074410	050371 - FROM NONGOMA TO MTUBATUBA AND RETUR	N		
12.4	22076I2207SN10050372 - NONGOMA TO HLABISA				
		A TO HLABISA AND RETURN			
12.5	220761220761001	51383 - NONGOMA TO MAHHASHINI			
	(R) ALONG ROA R618 AND PROC	D R66. AT MSHANELO AREA TURN (L) ON ROAD D1817 1	FO ESIQOKOI B20 WHERE C	IG ROAD R618 TO NGOMI AREA, AT NHLOPHENKULU AREA TURN WENI AREA AND RETURN ALONG THE SAME ROUTE TO ROAD TO OMMUNITY RANK IS PASSENGERS WILL BE OFF-LOADED AND E ALL THE WAY).	
12.6	22076l2209QU10	151384 - NONGOMA TO MANDENI			
	MELMOTH (DRC BECOME R66 AN TURN (R) TO RC	IP CAN BE MADE, NO PICK-UP) AND PROCEED ALONG T ND REACH ESHOWE, (DROP OFF IS MADE NO PICK-UP)	THE SAME RC AND PROCED PROCEED TO	PROCEED TO THE JUNCTION, TURN (L) AND PROCEED TO IAD BUT RETURN TO BE R34 TO NDUNDULE WHERE THE ROAD ED TO GINGINDLOVU AND TURN (R) ALONG RD R102 TO DARNAL. D ISITHEBE ON THE SAME ROAD, OFF LOADING IS MADE AND TURN TRIP.	
12.7	22076l21007X10	151382 - NONGOMA TO HLABISA			
		IA TAXI RANK TURN (L) TO MAIN ROAD AND TURN (R) AL) BE MANDE ALONG THIS ROUTE).	LONG (R618)	VIA BUXEDEN TO APPROVED TAXI RANK IN HLABISA (NO PICK OR	
12.8	220761220761001	51385 - NONGOMA TO NJOKWE			
		NG D 1860 TO MADUMA AREA AND REACH ROAD D1859		ANWENI, TURN LEFT ALONG ROAD P234. AT NGXONGWANE AREA, VIA KWA-VILANE RETURNING BACK TO ROAD R618 BACK TO	
				ONG ROAD D1813 TO ESIBONELO AREA, AND RETURN TO IMUNITY TAXI STOP AND RETURN ALONG THE SAME ROUTE.	
		TURN RIGHT ALONG ROAD D1814 VIA SINQANDA, ESH		JOKWE AREA WHERE THE TAXI STOP IS. ON RETURN, FROM IN ROAD D1815 FROM SOVANE AREA AND JOIN ROAD P234 TO	
		Y, ALONG THE ROAD P234AT KWA-NYAWO AREA, TURN P WILL BE MADE ALL THE WAY).	LEFT ALON	G ROAD D1815 TO SOVANE AND RETURN ALONG THE SAME ROAD.	
12.9	22076l2206YH10	151386 - NONGOMA TO ULUNDI.			
		I RANK IN ULUNDI WHERE LOAD OFF PASSENGERS WII		ED TO ULUNDI, AT THE SECOND ROBOT, TURN LEFT INTO D UP AT THE RANK IN RETURN (DROP AND PICK UP WILL BE MADE	
12.10	22076I1205CN10	151387 - NONGOMA TO VOSLOORUS.			
	VRYHEID TURN TURN RIGHT IN JUNCTION TURI PROCEED TO R PICK UPS) ON P BE DROPPED O	LEFT INTO ROAD R69 AND CROSS OVER R34 REACHIN: TO ROAD R34 PROCEED STRAIGHT ALONG THE MAIN R N RIGHT ALONG NIT PROCEED STRAIGHT TO VOLKRUS OBOTS TURN LEFT ALONG ROAD R23 TO HEIDELBURG ROCEEDING JUST BEFORE HEIDELBURG CROSS OVER FF, TURN RIGHT AND ENTER N3 HIGHWAY TO JOHANNI ROSS OVER TO ROBOTS TO THE APPROVED TAXI RANK	G T JUNCTIO OAD PASS U T AS OUR RE PROCEED S N3 SUBWAY ESBURG. AT	D STRAIGHT ALONG THE MAIN ROAD PASS NGOME BEFORE N TAKE LEFT ALONG ROAD R33 TO DUNDEE AT BLOOD RIVER TRECHT (NO PICK UP OR DROP) AND PROCEED TO NEWCASTLE T FREHMENT POINT (NO PASSENGERS WILL BE PICKED UP) AND TRAIGHT TO BELFOUR (DROP CAN BE MADE AT BELFOUR, NO , DROP CAN BE MADE AT HEILDELBURG IF NO PASSENGERS TO 30KSBURG VOLKRUST TURN LEFT ALONG BARRY MARIAN IN WITH A LOAD ALONG THE SAME ROUTE (NO PICK UPS TO BE	
12.11	22076122074410	151388 - NONGOMA TO MTUBATUBA:			
		618, CROSS OVER N2 TO MTUBATUBA TAXI RANK WHE		R618 VIA HLABISA, DROP IS MADE (NO PICK-UPS) AND PROCEED DING AND LOADING IS DONE ON RETURN. (NO PICK-UPS SHALL BE	
12.12	22076l2202BQ10	050359 - NONGOMA TO NEWCASTLE			
	TO R33 ALONG CAN BE MADE C		-JUNCTION T MADADENI (

-	1		
		transport	GAZETTE
Q2		Department:	LGKZNG18-2020-DEC
		Transport	
200	ASUKUNE SAME	Province of KwaZulu-Nata	REGION: ALL
12.13	22076l2207J5100	050360 - NONGOMA TO VRYHEID	
	FROM NONGOM	IA TAXI RANK, TURN LEFT INTO R618, I D R69, PROCEED ALONG TO VRYHEID	PROCEED ALONG R618 TO NGOME (DROP CAN BE MADE ONLY), PROCEED ALONG R618 AND FAXI RANK. OFFLOAD, LOAD AND RETURN ALONG FORWARD ROUTE IN REVERSE.
12.14	220761220761000	50361 - NONGOMA TO PONGOLA	
	MAGUDU ALONO		PROCEED ALONG R66 AND PASS MAHLANGASI (DROP CAN BE MADE), AND PROCEED TO ALONG N2 ROAD, ENTERING TOWN, AND TURN RIGHT TO THE APPROVED TAXI RANK IN WARD ROUTE IN REVERSE.
12.15	22076l22077Z100	050362 - NONGOMA TO MKHUZE	
	LEFT ALONG P23 OVER TO N2 TO ROUTE IN REVE	34, AND PASS EKUTHOKOZENI (PICK MKHUZE MAIN ROAD AND TURN LEFT RSE.	AD AND PROCEED TO THE JUNCTION AND TAKE RIGHT ALONG R618 AT SIPHAMBANWENI, TURN UPS IS MADE SUBJECT TO CONDITION 5 BELOW), PROCEED ALONG P234 TO N2 AND CROSS TO APPROVED TAXI RANK AT MKHUZE. OFFLOAD AND LOAD RETURN ALONG THE FORWARD
12.16	22076l2207XJ100	050363 - NONGOMA TO EMPANGENI	
	(NO PICK AND D MADE, NO PICK	ROP MADE), PROCEED TO MATUBATU	ROAD AT THE JUNCTION TURN RIGHT ALONG R618, AND PASS ALONG BUXEDEN AND HLABISA BA, AT THE N2 JUNCTION, TURN RIGHT INTO N2 AND PROCEED TO RICHARDS BAY (DROP IS NGENI AND DROP OFF ONLY PASSENGERS AT 'B' RANK AND PROCEED TO 'A' RANK. OFF-LOAD, REVERSE.
	WILL BE MADE C	A TAXI RANK, TURN RIGHT ALONG R6	AND PASS ULUNDI (NO PICK OR DROP) AND PROCEED TO MELMOTH ALONG R66 AND DROP IDULU (DROP ONLY), AND PROCEED ALONG R34 TO EMPANGENI. OFFLOAD AND LOAD AT ARD ROUTE IN REVERSE.
12.17	220761220761000	50365 - NONGOMA TO UMFOLOZI	
	L428 TO EZIMPIS D1819 TO KWA-M D1818 AND PRO PHANGODE AND	SINI AREA (DROPPING ONLÝ) AND RET MINYA AREA, INTO R618, TURN RIGHT CEED TO KWAMPUNZA AREA AND RE D RETURN TO R66. PROCEED ALONG F	HT INTO R66, PROCEED ALONG R66 AND PASS HOLINYOKA (DROPPING ONLY), TURN LEFT TO URN TO R66, PROCEEDING ALONG R66 TO DENGE AREA (DROP ONLY), TURN RIGHT INTO TO NONGOMA TOWN 2 INTO R66 AND PROCEED TO KWA-GOMONDO AREA, TURN LEFT ALONG URN TO R66. PROCEED ALONG R66 TO ESIGANGENI AREA AND TURN RIGHT INTO D1821 TO I66 TO MFEMFENI AREA, TURN LEFT INTO P703 TO MATHENI AREA AND UKHUKHO AND RETURN D TO MFOLOZI APPROVED TAXI RANK AND RETURN ALONG THE FORWARD ROUTE IN
12.18	220761220761000	50366 - NONGOMA TO MAPHOPHOMA	
	LEFT INTO D185 PASS MPUMALA BACK INTO D181	5 TO EKUVUKENI AREA AND RETURN NGA AREA AND RETURN BACK INTO I 10. PROCEED ALONG D1810 AND PAS	T INTO MAIN ROAD, INTO ESIKHALENI AREAS TURN LEFT INTO D1810 TO MAPHOPHOMA. TURN 3ACK INTO D1810. PROCEED ALONG D1810 AND TURN RIGHT INTO D1853 TO SHELEZA AND 1810. PROCEED ALONG D1810 AND TURN LEFT INTO D1903 TO DABHAZI AREA AND RETURN 5 HLAMBANYATHI AREA , INTO R618 AND PASS HLABISA AND PROCEED TO MAPHOPHOMA ALONG THE FORWARD ROUTE IN REVERSE.
12.19	220761220761000	50367 - NONGOMA TO BUXEDEN	
			8, AT ESIPHAMBANWENI TURN RIGHT INTO D1801 TO ESIKHOKHWANENI, TURN RIGHT INTO O ESIDINSINI AND PASS NJAMPELA AREA INTO D1810, TURN RIGHT INTO R66 INTO NONGOMA
	TO R618 AND PF	ED TAXI RANK IN NONGOMA UP TO R6	8 PROCEED TO DUSHWINI, TURN LEFT INTO D1857 TO DONGOTHULI AREA, AND RETURN BACK IRN LEFT INTO D2032 TO MTHWADLANA AREA AND RETURN BACK INTO R618 TO BUXEDEN TAXI WARD ROUTE IN REVERSE.
12.20	220761220761000	50368 - NONGOMA TO USUTHU	
			T INTO R66, AT ESIGANGENI AREA TURN RIGHT TO D1821 TO PHANGODE, TURN RIGHT INTO LOAD AND RETURN ALONG THE FORWARD ROUTE IN REVERSE.

		transport			GAZETTE
9		Department: Transport			LGKZNG18-2020-DEC
-	ALLIGUIKUNE SAME	Province of KwaZulu-Natal			REGION: ALL
1)	Application Nun	nber: APP0126451	2)	Gazette Number	r: LGKZNG18-2020-DEC
3)	Applicant: A NA ID NO. 78091751 Association: PH		4)	Applicant Addre P O BOX 1744 PINETOWN 3600	955:
5)	Existing Licence ID NO. NOT APP	Holder: NOT APPLICABLE LICABLE	6)	Existing Licence NOT APPLICABI	e Holder Address: LE
7)	Type of applicat	ion: NEW OPERATING LICENCE	8)	Operating Licen	ice Number: 1267652
9)	Vehicle Type: M	INIBUS	10)	1 X 15 (SEATED) + 0 (STANDING)
11)	Region: GREAT	ER NORTH			
12.1	FROM PHOENIX PHOENIX HIGHV PASSENGERS, L UP PASSENGER	EFT TO FERNHAM DRIE, PICK UP PASSEN	PICK UP PASSENGERS, L NG BURY, PICK UP PASS GERS INTO INDUSTRIAL ASSENGERS RIGHT TO F	SENGERS, CROSS PH PARK DRIVE PICK U	FROAD, PICK UP PASSENGERS, RIGHT TO OENIX HIGHWAY TO LENHAM DRIVE PICK UP P PASSENGERS LEFT TO HUNSLET DRIVE PICK PICK UP PASSENGERS TO HILLHEAD DRIVE
12.2	2 KZPRERC2759447 - INNER CIRCLE UNIT 1, 2, 3, 4, 7 AND 8 FROM PHOEMIX TAXI RANK NO.86, LEFT TO LONGCROFT PICK UP PASSENGERS, RIGHT TO PHOENIX HIGHWAY PICK UP PASSENGERS, RIGHT TO RIDGECRORT DRIVE PICK UP PASSENGERS, RIGHT TO LONGBURRY DRIVE PICK UP PASSENGERS, LEFT TO CROFTBURY DRIVE PICK UP PASSENGERS, LEFT TO EASTBURY DRIVE PICK UP PASSENGERS, RIGHT TO WHITE HOUSE SHOPPING CENTRE. FROM WHITE HOUSE SHOPPING CENTRE INTO R103 LEFT INTO PHOENIX HIGHWAY, LEFT TO GREENBURY DRIVE, LEFT TO DALEVIEW DRIVE, LEFT TO STONEBRIDGE DRIVE, LEFT TO RISEGATE DRIVE, LEFT TO STONEBRIDGE DRIVE AGAIN, RIGHT TO GREENBURY DRIVE, LEFT TO TOWER ROAD, LEFT TO CARDINAL ROAD, RIGHT TO STONEBRIDGE DRIVE, LEFT TO ACARA STREET, LEFT TO STONEBRIDGE DRIVE, LEFT TO PHOENIX HIGHWAY, RIGHT TO PANDORA INTO PHOENIX PLAZA TAXI RANK NO.86.				
12.3	KZPRERC2759496 - INNER CIRCLE UNIT 1, 2, 3, 4, 5, 6, 7, 8, 9, 10, 11, 12 AND 13 FROM PHOENIX TAXI RANK NO. 86 TO PANDORA ROAD, RIGHT TO LONGCROFT PICK UP PASSENGERS, RIGHT TO LONGBURY DRIVE PICK UP PASSENGERS, INTO LENHAM DRIVE PICK UP PASSENGERS, LEFT TO WHETSTONE DRIVE, PICK UP PASSENGERS, LEFT TO BROOKSTONE DRIVE PICK UP PASSENGERS AND RETURN AT THE CLINIC, PICK UP PASSENGERS, LEFT TO FERNHAM DRIVE PICK UP PASSENGERS, LEFT TO PHOENIX INDUTRIAL PARK PICK UP PASSENGERS RIGHT TO PHOENIX HIGHWAY PICK UP PASSENGERS LEFT TO CLAYFIELD DRIVE PICK UP PASSENGERS, LEFT TO CRANBROOK DRIVE PICK UP PASSENGERS, RIGHT TO ROCKFORD DRIVE, LEFT TO REDBURY DRIVE, LEFT TO RUSTON PLACE PICK UP PASSENGERS, LEFT TO PHOENIX HIGHWAY PICK UP PASSENGERS, LEFT TO REDBURY DRIVE, LEFT TO RUSTON PLACE PICK UP PASSENGERS, LEFT TO PHOENIX HIGHWAY PICK UP PASSENGERS, RIGHT TO ROCKFORD DRIVE, LEFT TO REDBURY DRIVE, LEFT TO RUSTON PLACE PICK UP PASSENGERS, LEFT TO PHOENIX HIGHWAY PICK UP PASSENGERS, RIGHT TO RO3 INTO WHITE HOUSE AND RETURN ON THE SAME ROUTE.				
12.4					
12.5					
12.6	FROM PHOENIX UP PASSENGER DRIVE PICK UP I HANNAFORD DF LEFT TO CARDH TO TENANCE PA PASSENGERS, F PICK UP PASSEI	S RIGHT TO CHARTFORD DRIVE PCICK UP PASSENGERS, RIGHT TO ALLENFORD DRIV IIVE PICK UP PASSENGERS, LEFT TO CANE AM DRIVE AND RETURN ON CARDHAM DRI IRK DRIVE PICK UP PASSENGERS, RIGHT T	Š, RÍGHT TO PANDORA F PASSENGERS, RIGHT T CE PICK UP PASSENGEF HAVEN DRIVE PICK UP IVE TO JOIN CRESTBRO TO CENTRAL PARK DRIV SSENGERS, LEFT TO BI K UP PASSENGERS, RIG	O CHARTFORD DRIV IS, LEFT TO DIPSIDE PASSENGERS, INTO OK DRIVE, LEFT TO F E PICKUP PASSENGE ROOKDALE DRIVE PIG SHT TO PHOENIX HIG	BROOKDALE DRIVE PICKUP PASSENGERS, ALMVIEW DRIVE PICK UP PASSENGERS LEFT ERS, RIGHT TOPALMVIEW DRIVE PICKUP CK UP PASSENGERS TO CANEHAVEN DRIVE
12.7	FROM PHOENIX HIGHWAY PICK RUDMORE DRIV PASSENGERS, L PICK UP PASSEI HANNAFORD DF	E PICK UP PASSENGERS, LEFT TO FORES EFT TO JG CHAMPION PICK UP PASSENGE NGERS, LEFT TO CANEHAVEN DRIVE PICK	IVE PICK UP PASSÉNGE THAVEN DRIVE PICK UP ERS, LEFT TO CANEHAV UP PASSENGERS, LEFT	ERS, LEFT TO GROVE PASSENGERS, RIGH EN DRIVE PICK UP PA TO FOREST HAVEN	END DRIVE PICK UP PASSENGERS, LEFT TO T TO VIEWHAVEN DRIVE PICK UP ASSENGERS, LEFT TO FOREST HAVEN DRIVE

		transport Department: Transport Province of KwaZulu-Nata	ıl	GAZETTE LGKZNG18-2020-DEC REGION: ALL
12.8	FROM PHOENIX WHITEHOUSE P LEFT TO M27 (J/ PHOENIX TO VE FROM PHOENIX PASSENGERS R UP PASSENGER STREET TAXI R/ RETURN ROUTE	ICK UP POINT, PICK UP PASSENGERS ABU NGCOBO DRIVE) INTO IRELAND S RULAM (ALTERNATIVE ROUTE) TAXI RANK NO.86 PICK UP PASSENG IIGHT TO INDUSTRIAL PARK PICK UP IS, LEFT TO JG CHAMPION DRIVE PIC ANK IN VERULAM. STREET TAXI RANK IN VERULAM, INT	CHIGHWAY PCIK UP PASSENGER, TO RANK NO.10 S CONTINUE TO MT EDGECOMBE PICK UP POINT STREET VERULAM AND RETURN ON THE SAME RO ERS LEFT TO PEGASUS STREET PICK UP PASSEN PASSENGERS, RIGHT TO FERNHAM DRIVE PICK L K UP PASSENGERS, LEFT TO R102 (GOPALAL HUF O M27 (JABU NGCOBO) RIGHT TO OLD MAIN ROA	PICK UP PASSENGERS CÓNTINUE ON R103, DUTE. NGERS LEFT TO PHOENIX HIGHWAY PCIK UP JP PASSENGERS, LEFT TO LENHAM DRIVE PICK RBANS) RIGHT TO M27, LEFT RO IRELNAD
12.9	FROM PHOENIX PARTHENON PIO	CK UP PASSENGERS RIGHT TO PHOE	PICK UP PASSENGERS LEFT TO PANDORA STRE NIX HIGHWAY PICK UP PASSENGERS RIGHT TO F OMBE AND RETURN TO PHOENIX PLAZA TAXI RA	R102, LEFT TO SIPHOSETHU ROAD, LEFT TO
12.10	FROM PHOENIX PARTHENON PIC FLANDERS DRIV STREET, LEFT T RANK 39 IN DUR FROM BRAMFIS RANK 57 IN DUR FROM JULIUS N RANK 250 IN DU	CK UP PASSENGERS, RIGHT TOPHOE (F, INTO M41, RIGHT INTO BRAMFISHI O A B XUMA STREET INTO RANK NO. IBAN HER ROAD LEFT TO GREY STREET LE IBAN YERERE AVENUE RIGHT TO MARKET RBAN HER ROAD INTO DAVID WEBSTER ST	PICK UP PASSENGERS, LEFT TO PANDORA STR NIX HIGHWAY PICK UP PASSENGERS, RIGHT TO ER ROAD, LEFT TO SOLDIERS WAY LEFT TO DENN 79 IN DURBAN. EFT TO PRINCE EDWARD STREET TO RANK NO.39 ROAD RIGHT TO JOHANNES NKOSI STREET TO R REET RIGHT TO JULIUS NYERERE AVENUE, RIGH	R102, LEFT TO SIPHOSETHU ROAD, LEFT TO NIS HURLEY STREET, LEFT TO INGCUCE IN DURBAN AND RETURN TO PHOENIX. RANK 57 IN DURBAN AND RETURN TO PHOENIX.

		transport			GAZETTE
9		Department:		I	LGKZNG18-2020-DEC
-	ALLIGUIKUNE SAME	Transport Province of KwaZulu-Natal		ļ	REGION: ALL
1)	Application Nun	nber: APP0126453	2)	Gazette Number:	LGKZNG18-2020-DEC
3)	Applicant: A NA ID NO. 78091751 Association: PH		4)	Applicant Addres P O BOX 1744 PINETOWN 3600	s:
5)	Existing Licence ID NO. NOT APP	Holder: NOT APPLICABLE LICABLE	6)	Existing Licence	
7)	Type of applicat	ion: NEW OPERATING LICENCE	8)	Operating Licence	e Number: 1276867
9)	Vehicle Type: M	INIBUS	10)	1 X 15 (SEATED) -	+ 0 (STANDING)
11)	Region: GREAT	ER NORTH			
12.1	FROM PHOENIX PHOENIX HIGHV PASSENGERS, L UP PASSENGER		ICK UP PASSENGERS, L IG BURY, PICK UP PASSI GERS INTO INDUSTRIAL SSENGERS RIGHT TO P	ENGERS, CROSS PHO PARK DRIVE PICK UP I	ENIX HIGHWAY TO LENHAM DRIVE PICK UP PASSENGERS LEFT TO HUNSLET DRIVE PICK
12.2	2 KZPRERC2759447 - INNER CIRCLE UNIT 1, 2, 3, 4, 7 AND 8 FROM PHOEMIX TAXI RANK NO.86, LEFT TO LONGCROFT PICK UP PASSENGERS, RIGHT TO PHOENIX HIGHWAY PICK UP PASSENGERS, RIGHT TO RIDGECRORT DRIVE PICK UP PASSENGERS, RIGHT TO LONGBURRY DRIVE PICK UP PASSENGERS, LEFT TO CROFTBURY DRIVE PICK UP PASSENGERS, LEFT TO EASTBURY DRIVE PICK UP PASSENGERS, RIGHT TO WHITE HOUSE SHOPPING CENTRE. FROM WHITE HOUSE SHOPPING CENTRE INTO R103 LEFT INTO PHOENIX HIGHWAY, LEFT TO GREENBURY DRIVE, LEFT TO DALEVIEW DRIVE, LEFT TO STONEBRIDGE DRIVE, LEFT TO RISEGATE DRIVE, LEFT TO STONEBRIDGE DRIVE AGAIN, RIGHT TO GREENBURY DRIVE, LEFT TO TOWER ROAD, LEFT TO CARDINAL ROAD, RIGHT TO STONEBRIDGE DRIVE, LEFT TO ACARA STREET, LEFT TO STONEBRIDGE DRIVE, LEFT TO PHOENIX HIGHWAY, RIGHT TO PANDORA INTO PHOENIX PLAZA TAXI RANK NO.86.				
12.3	KZPRERC2759496 - INNER CIRCLE UNIT 1, 2, 3, 4, 5, 6, 7, 8, 9, 10, 11, 12 AND 13 FROM PHOENIX TAXI RANK NO. 86 TO PANDORA ROAD, RIGHT TO LONGCROFT PICK UP PASSENGERS, RIGHT TO LONGBURY DRIVE PICK UP PASSENGERS, INTO LENHAM DRIVE PICK UP PASSENGERS, LEFT TO WHETSTONE DRIVE, PICK UP PASSENGERS, LEFT TO BROOKSTONE DRIVE PICK UP PASSENGERS AND RETURN AT THE CLINIC, PICK UP PASSENGERS, LEFT TO FERNHAM DRIVE PICK UP PASSENGERS, LEFT TO PHOENIX INDUTRIAL PARK PICK UP PASSENGERS RIGHT TO PHOENIX HIGHWAY PICK UP PASSENGERS LEFT TO CLAYFIELD DRIVE PICK UP PASSENGERS, LEFT TO CRANBROOK DRIVE PICK UP PASSENGERS, RIGHT TO ROCKFORD DRIVE, LEFT TO REDBURY DRIVE, LEFT TO RUSTON PLACE PICK UP PASSENGERS, LEFT TO PHOENIX HIGHWAY PICK UP PASSENGERS, LEFT TO REDBURY DRIVE, LEFT TO RUSTON PLACE PICK UP PASSENGERS, LEFT TO PHOENIX HIGHWAY PICK UP PASSENGERS, RIGHT TO ROCKFORD DRIVE, LEFT TO REDBURY DRIVE, LEFT TO RUSTON PLACE PICK UP PASSENGERS, LEFT TO PHOENIX HIGHWAY PICK UP PASSENGERS, RIGHT TO RO3 INTO WHITE HOUSE AND RETURN ON THE SAME ROUTE.				
12.4					
12.5					
12.6	FROM PHOENIX UP PASSENGER DRIVE PICK UP I HANNAFORD DF LEFT TO CARDH TO TENANCE PA PASSENGERS, F PICK UP PASSEI	S RIGHT TO CHARTFORD DRIVE PCICK UP PASSENGERS, RIGHT TO ALLENFORD DRIV IIVE PICK UP PASSENGERS, LEFT TO CANE	I, RIGHT TO PANDORA R PASSENGERS, RIGHT T E PICK UP PASSENGERS HAVEN DRIVE PICK UP F VE TO JOIN CRESTBROO O CENTRAL PARK DRIVI SSENGERS, LEFT TO BR (UP PASSENGERS, RIGI	O CHARTFORD DRIVE S, LEFT TO DIPSIDE RC PASSENGERS, INTO BI DK DRIVE, LEFT TO PA E PICKUP PASSENGER ROOKDALE DRIVE PICK HT TO PHOENIX HIGHV	ROOKDALE DRIVE PICKUP PASSENGERS, LMVIEW DRIVE PICK UP PASSENGERS LEFT IS, RIGHT TOPALMVIEW DRIVE PICKUP (UP PASSENGERS TO CANEHAVEN DRIVE
12.7	FROM PHOENIX HIGHWAY PICK RUDMORE DRIV PASSENGERS, L PICK UP PASSEI HANNAFORD DF	E PICK UP PASSENGERS, LEFT TO FOREST EFT TO JG CHAMPION PICK UP PASSENGE NGERS, LEFT TO CANEHAVEN DRIVE PICK (IVE PICK UP PASSENGEI THAVEN DRIVE PICK UP TRS, LEFT TO CANEHAVE UP PASSENGERS, LEFT	RS, LEFT TO GROVE E PASSENGERS, RIGHT EN DRIVE PICK UP PAS TO FOREST HAVEN DF	ND DRIVE PICK UP PASSENGERS, LEFT TO TO VIEWHAVEN DRIVE PICK UP SENGERS, LEFT TO FOREST HAVEN DRIVE

		transport Department: Transport Province of KwaZulu-Nata	1	GAZETTE LGKZNG18-2020-DEC REGION: ALL
12.8	FROM PHOENIX WHITEHOUSE P LEFT TO M27 (J/ PHOENIX TO VE FROM PHOENIX PASSENGERS P UP PASSENGER STREET TAXI R/ RETURN ROUTE	ICK UP POINT, PICK UP PASSENGERS ABU NGCOBO DRIVE) INTO IRELAND S RULAM (ALTERNATIVE ROUTE) TAXI RANK NO.86 PICK UP PASSENG RIGHT TO INDUSTRIAL PARK PICK UP IS, LEFT TO JG CHAMPION DRIVE PIC ANK IN VERULAM. E STREET TAXI RANK IN VERULAM, INT	K HIGHWAY PCIK UP PASSENGER, TO RANK NO.10 S CONTINUE TO MT EDGECOMBE PICK UP POINT I STREET VERULAM AND RETURN ON THE SAME RC ERS LEFT TO PEGASUS STREET PICK UP PASSEN PASSENGERS, RIGHT TO FERNHAM DRIVE PICK L K UP PASSENGERS, LEFT TO R102 (GOPALAL HUF O M27 (JABU NGCOBO) RIGHT TO OLD MAIN ROAI	PICK UP PASSENGERS CÓNTINUE ON R103, DUTE. NGERS LEFT TO PHOENIX HIGHWAY PCIK UP JP PASSENGERS, LEFT TO LENHAM DRIVE PICK RBANS) RIGHT TO M27, LEFT RO IRELNAD
12.9	KZPRERC275979 FROM PHOENIX PARTHENON PIO	90 - PHOENIX TO MT EDGECOMBE TAXI RANK NO.86 IN PHOENIX PLAZA CK UP PASSENGERS RIGHT TO PHOE	NPICK UP PASSENGERS LEFT TO PANDORA STRE NIX HIGHWAY PICK UP PASSENGERS RIGHT TO F OMBE AND RETURN TO PHOENIX PLAZA TAXI RA	R102, LEFT TO SIPHOSETHU ROAD, LEFT TO
12.10	FROM PHOENIX PARTHENON PIC FLANDERS DRIV STREET, LEFT T RANK 39 IN DUR FROM BRAMFIS RANK 57 IN DUR FROM JULIUS N RANK 250 IN DU	CK UP PASSENGERS, RIGHT TOPHOE /E, INTO M41, RIGHT INTO BRAMFISHI O A B XUMA STREET INTO RANK NO. IBAN HER ROAD LEFT TO GREY STREET LI IBAN YERERE AVENUE RIGHT TO MARKET RBAN HER ROAD INTO DAVID WEBSTER ST	NICK UP PASSENGERS, LEFT TO PANDORA STRE NIX HIGHWAY PICK UP PASSENGERS, RIGHT TO I ER ROAD, LEFT TO SOLDIERS WAY LEFT TO DENN 79 IN DURBAN. EFT TO PRINCE EDWARD STREET TO RANK NO.39 ROAD RIGHT TO JOHANNES NKOSI STREET TO R REET RIGHT TO JULIUS NYERERE AVENUE, RIGHT	R102, LEFT TO SIPHOSETHU ROAD, LEFT TO NIS HURLEY STREET, LEFT TO INGCUCE IN DURBAN AND RETURN TO PHOENIX. NANK 57 IN DURBAN AND RETURN TO PHOENIX.

1		transport Department:		
2		Transport Province of KwaZulu-Natal		LGKZNG18-2020-DEC REGION: ALL
1)	Application Nun	nber: APP0126454	2)	Gazette Number: LGKZNG18-2020-DEC
3)	Applicant: L NA ID NO. 83070650 Association: PH		4)	Applicant Address: 04 DAVALLEN AVENUE GLENASHLEY DURBAN 4051
5)	Existing Licence ID NO. NOT APP	e Holder: NOT APPLICABLE PLICABLE	6)	Existing Licence Holder Address: NOT APPLICABLE
7)	Type of applicat	tion: NEW OPERATING LICENCE	8)	Operating Licence Number: 1263543
9)	Vehicle Type: M	INIBUS TAXI	10)	1 X 9-16 (SEATED) + 0 (STANDING)
11)	Region: GREAT	ER NORTH	-	
12.1	FROM PHOENIX PHOENIX HIGHV PASSENGERS, L UP PASSENGEF	VAY, PICK UP PASSENGERS, RIGHT TO LONG BURY, PICH LEFT TO FERNHAM DRIE, PICK UP PASSENGERS INTO INI	K UP PASSE DUSTRIAL I RIGHT TO P	EFT TO LONGCROFT ROAD, PICK UP PASSENGERS, RIGHT TO ENGERS, CROSS PHOENIX HIGHWAY TO LENHAM DRIVE PICK UP PARK DRIVE PICK UP PASSENGERS LEFT TO HUNSLET DRIVE PICK HOENIX HIGHWAY, PICK UP PASSENGERS TO HILLHEAD DRIVE
12.2	2 KZPRERC2759447 - INNER CIRCLE UNIT 1, 2, 3, 4, 7 AND 8 FROM PHOEMIX TAXI RANK NO.86, LEFT TO LONGCROFT PICK UP PASSENGERS, RIGHT TO PHOENIX HIGHWAY PICK UP PASSENGERS, RIGHT TO RIDGECRORT DRIVE PICK UP PASSENGERS, RIGHT TO LONGBURRY DRIVE PICK UP PASSENGERS, LEFT TO CROFTBURY DRIVE PICK UP PASSENGERS, LEFT TO EASTBURY DRIVE PICK UP PASSENGERS, RIGHT TO WHITE HOUSE SHOPPING CENTRE. FROM WHITE HOUSE SHOPPING CENTRE INTO R103 LEFT INTO PHOENIX HIGHWAY, LEFT TO GREENBURY DRIVE, LEFT TO DALEVIEW DRIVE, LEFT TO STONEBRIDGE DRIVE, LEFT TO RISEGATE DRIVE, LEFT TO STONEBRIDGE DRIVE AGAIN, RIGHT TO GREENBURY DRIVE, LEFT TO TOWER ROAD, LEFT TO CARDINAL ROAD, RIGHT TO STONEBRIDGE DRIVE, LEFT TO ACARA STREET, LEFT TO STONEBRIDGE DRIVE, LEFT TO PHOENIX HIGHWAY, RIGHT TO PANDORA INTO PHOENIX PLAZA TAXI RANK NO.86.			
12.3	KZPRERC2759496 - INNER CIRCLE UNIT 1, 2, 3, 4, 5, 6, 7, 8, 9, 10, 11, 12 AND 13 FROM PHOENIX TAXI RANK NO. 86 TO PANDORA ROAD, RIGHT TO LONGCROFT PICK UP PASSENGERS, RIGHT TO LONGBURY DRIVE PICK UP PASSENGERS, INTO LENHAM DRIVE PICK UP PASSENGERS, LEFT TO WHETSTONE DRIVE, PICK UP PASSENGERS, LEFT TO BROOKSTONE DRIVE PIC UP PASSENGERS AND RETURN AT THE CLINIC, PICK UP PASSENGERS, LEFT TO FERNHAM DRIVE PICK UP PASSENGERS, LEFT TO PHOENIX INDUTRIAL PARK PICK UP PASSENGERS RIGHT TO PHOENIX HIGHWAY PICK UP PASSENGERS LEFT TO CLAYFIELD DRIVE PICK UP PASSENGERS, LEFT TO CRANBROOK DRIVE PICK UP PASSENGERS, RIGHT TO ROCKFORD DRIVE, LEFT TO REDBURY DRIVE, LEFT TO RUSTON PLACE PICK UP PASSENGERS, LEFT TO PHOENIX HIGHWAY PICK UP PASSENGERS, RIGHT TO RI3 INTO WHITE HOUSE AND RETURN ON THE SAME ROUTE.			DRIVE, PICK UP PASSENGERS, LEFT TO BROOKSTONE DRIVE PICK RNHAM DRIVE PICK UP PASSENGERS, LEFT TO PHOENIX SSENGERS LEFT TO CLAYFIELD DRIVE PICK UP PASSENGERS, LEFT TO REDBURY DRIVE, LEFT TO RUSTON PLACE PICK UP
12.4				
12.5	KZPRERC2759594 - PALM VIEW ROUTE INNER CIRCLE UNIT 20, 21, 23 AND 25 FROM PHOENIX PLAZA TAXI RANK NO.86 LEFT TO PERGUSUS ROAD PICK UP PASSENGERS, RIGHT TO PHOENIX HIGHWAY PICK UP PASSENGERS, LEFT TO HANNAFORD DRIVE PICK UP PASSENGERS, RIGHT TO CANEHAVEN DRIVE PICK UP PASSENGERS, RIGHT TO JG CHAMPION DRIVE PICK UP PASSENGERS, LEFT TO PALMVIEW DRIVE PICK UP PASSENGERS, RIGHT TO TRENANCE PARK DRIVE PICK UP PASSENGERS, LEFT TO CANTRAL PARK DRIVE PICK UP PASSENGERS LEFT TO PALMVIEW DRIVE PICK UP PASSENGERS RIGHT TO JG CHAMPION DRIVE PICK UP PASSENGERS, LEFT TO CANTRAL PARK DRIVE PICK UP PASSENGERS LEFT TO PALMVIEW DRIVE PICK UP PASSENGERS RIGHT TO JG CHAMPION DRIVE PICK UP PASSENGERS, LEFT TO CANEHAVEN DRIVE PICK UP PASSENGERS, LEFT TO HANNAFORD DRIVE PICK UP PASSENGERS RIGHT TO PHOENIX HIGHWAY PICK UP PASSENGERS, LEFT TO DADADA BOAD TO PHOENIX TAXI RANK NO.86 IN PHOENIX PICA.			
12.6	KZPRERC2759643 - TERRANCE MANOR ROUTE UNTI 15, 19, 20, 23 AND 24 FROM PHOENIX PLAZA RANK NO.36 PICK UP PASSENGERS, RIGHT TO PANDORA ROAD PICK UP PASSENGERS RIGHT TO PHARTHENON STREET PICK UP PASSENGERS RIGHT TO CHARTFORD DRIVE PICK UP PASSENGERS, RIGHT TO CHARTFORD DRIVE PICK UP PASSENGERS, LEFT TO SUNFORD DRIVE PICK UP PASSENGERS, RIGHT TO ALLENFORD DRIVE PICK UP PASSENGERS, LEFT TO DIPSIDE ROAD PICK UP PASSENGERS, LEFT TO HANNAFORD DRIVE PICK UP PASSENGERS, LEFT TO CANEHAVEN DRIVE PICK UP PASSENGERS, INTO BROOKDALE DRIVE PICKUP PASSENGERS, LEFT TO CARDHAM DRIVE AND RETURN ON CARDHAM DRIVE TO JOIN CRESTBROOK DRIVE, LEFT TO PALMVIEW DRIVE PICK UP PASSENGERS, TO TENANCE PARK DRIVE PICK UP PASSENGERS, RIGHT TO CENTRAL PARK DRIVE PICKUP PASSENGERS, RIGHT TOPALMVIEW DRIVE PICKUP PASSENGERS, RIGHT TO CRESTBROOK DRIVE PICK UP PASSENGERS, LEFT TO BROOKDALE DRIVE PICK UP PASSENGERS TO CANEHAVEN DRIVE PICK UP PASSENGERS, RIGHT TO CANEHAVEN UP PASSENGERS, LEFT TO BROOKDALE DRIVE PICK UP PASSENGERS TO CANEHAVEN DRIVE PICK UP PASSENGERS, RIGHT TO HANNAFORD DRIVE PICK UP PASSENGERS, RIGHT TOPHOENIX HIGHWAY, PICK UP PASSENGERS, LEFT TO LONGCROFT, RIGHT TO PANDORA STREET TO PHOENIX TAXI RANK NO.86 IN PHOENIX PLAZA.			
12.7	FROM PHOENIX HIGHWAY PICK RUDMORE DRIV PASSENGERS, I PICK UP PASSE HANNAFORD DF	UP PASSENGERS, LEFT TO STANMORE DRIVE PICK UP P E PICK UP PASSENGERS, LEFT TO FORESTHAVEN DRIVI LEFT TO JG CHAMPION PICK UP PASSENGERS, LEFT TO NGERS, LEFT TO CANEHAVEN DRIVE PICK UP PASSENGI	PASSENGER E PICK UP I CANEHAVE ERS, LEFT	TO PARTHENON PICK UP PASSENGERS, RIGHT TO PHOENIX 15, LEFT TO GROVE END DRIVE PICK UP PASSENGERS, LEFT TO PASSENGERS, RIGHT TO VIEWHAVEN DRIVE PICK UP IN DRIVE PICK UP PASSENGERS, LEFT TO FOREST HAVEN DRIVE TO FOREST HAVEN DRIVE PICK UP PASSENGERS, RIGHT TO PASSENGERS, LEFT TO LONGCROFT, RIGHT TO PANDORA ROAD

		transport Department: Transport Province of KwaZulu-Nata	11	GAZETTE LGKZNG18-2020-DEC REGION: ALL
12.8	FROM PHOENIX WHITEHOUSE P LEFT TO M27 (J/ PHOENIX TO VE FROM PHOENIX PASSENGERS P UP PASSENGERS STREET TAXI R/ RETURN ROUTE	ICK UP POINT, PICK UP PASSENGERS ABU NGCOBO DRIVE) INTO IRELAND S RULAM (ALTERNATIVE ROUTE) TAXI RANK NO.86 PICK UP PASSENG IIGHT TO INDUSTRIAL PARK PICK UP IS, LEFT TO JG CHAMPION DRIVE PIC ANK IN VERULAM. STREET TAXI RANK IN VERULAM, INT	K HIGHWAY PCIK UP PASSENGER, TO RANK NO.10 5 CONTINUE TO MT EDGECOMBE PICK UP POINT F STREET VERULAM AND RETURN ON THE SAME RC ERS LEFT TO PEGASUS STREET PICK UP PASSEN PASSENGERS, RIGHT TO FERNHAM DRIVE PICK U K UP PASSENGERS, LEFT TO R102 (GOPALAL HUF O M27 (JABU NGCOBO) RIGHT TO OLD MAIN ROAD	PICK UP PASSENGERS CONTINUE ON R103, DUTE. NGERS LEFT TO PHOENIX HIGHWAY PCIK UP JP PASSENGERS, LEFT TO LENHAM DRIVE PICK RBANS) RIGHT TO M27, LEFT RO IRELNAD
12.9	FROM PHOENIX PARTHENON PIO	CK UP PASSENGERS RIGHT TO PHOE	PICK UP PASSENGERS LEFT TO PANDORA STRE NIX HIGHWAY PICK UP PASSENGERS RIGHT TO F OMBE AND RETURN TO PHOENIX PLAZA TAXI RAI	102, LEFT TO SIPHOSETHU ROAD, LEFT TO
12.10	FROM PHOENIX PARTHENON PIC FLANDERS DRIV STREET, LEFT T RANK 39 IN DUR FROM BRAMFIS RANK 57 IN DUR FROM JULIUS N RANK 250 IN DU	CK UP PASSENGERS, RIGHT TOPHOE (F, INTO M41, RIGHT INTO BRAMFISHI O A B XUMA STREET INTO RANK NO. IBAN HER ROAD LEFT TO GREY STREET LE IBAN YERERE AVENUE RIGHT TO MARKET RBAN HER ROAD INTO DAVID WEBSTER ST	NPICK UP PASSENGERS, LEFT TO PANDORA STRE NIX HIGHWAY PICK UP PASSENGERS, RIGHT TO F ER ROAD, LEFT TO SOLDIERS WAY LEFT TO DENN 79 IN DURBAN. EFT TO PRINCE EDWARD STREET TO RANK NO.39 ROAD RIGHT TO JOHANNES NKOSI STREET TO R REET RIGHT TO JULIUS NYERERE AVENUE, RIGH	R102, LEFT TO SIPHOSETHU ROAD, LEFT TO NIS HURLEY STREET, LEFT TO INGCUCE IN DURBAN AND RETURN TO PHOENIX. ANK 57 IN DURBAN AND RETURN TO PHOENIX.

		transport Department: Transport Province of KwaZulu-Natal		GAZETTE LGKZNG18-2020-DEC REGION: ALL	
1)	Application Nur	nber: APP0126455	2)	Gazette Number: LGKZNG18-2020-DEC	
3)	Applicant: RS M ID NO. 65103159 Association: BE		4)	Applicant Address: 36 HARRISON-DRIVE GLEN-HILLS DURBAN NORTH 4051	
5)	Existing Licenc ID NO. NOT APP	e Holder: NOT APPLICABLE PLICABLE	6)	Existing Licence Holder Address: NOT APPLICABLE	
7)			8)	Operating Licence Number: NOTAVAILABLE	
9)	Vehicle Type: M		10)	1 X 15 (SEATED) + 0 (STANDING)	
11)	Region: DURBA	N CENTRAL			
12.1	FROM APPROVED TAXI RANK IN BROOK STREET, LEFT INTO THEATRE LANE, RIGHT INTO WEST STREET, RIGHT INTO BROAD STREET, RIGHT INTO SMITH STREET, LEFT INTO M4 / SOUTHERN FREEWAY, LEFT INTO N2, JOIN R56, TURN RIGHT TO WIMPY AND JOIN N2, PASSING MT. AYLIFF, MT. FRERE, QUMBU, TSOLO JUNCTION INTO MTATA, IDUTYWA, BUTTERWORTH, EAST LONDON.				
	NO PICKING UP	OF PASSENGERS ALONG THE WAY			
	N2 TOWARDS W DIRECT AND RE	/IMPY, JOIN R56 AND INTO N2 JÓINING SOUTHE TURN		H, IDUTYWA INTO MTATA, INTO MT. FRERE, INTO AYLIFF AND JOIN ND PROCEED TO APPROVED TAXI RANK IN THEATRE LANE,	
12.2	2206LS22019O1	0053288 - DURBAN TO MATATIELE			
	INBOUND: FROM APPROVED TAXI RANK IN BROOK STREET, LEFT INTO THEATRE LANE, RIGHT INTO WEST STREET, RIGHT INTO BROAD STREET, RIGHT INTO VICTORIA EMBANKMENT, LEFT M4, LEFT INTO N2 AGAIN JOINING R56, RIGHT TO WIMPY, PROCEED TO KOKSTAD (HOPE STREET), LEFT INTO MATATIELE TAXI RANK.				
	NO PICKING OF	PASSENGERS ALONG THE WAY			
		ED TAXI RANK IN MATATIELE, PROCEED TO KOP EEWAY (M4) AND PROCEED TO APPROVED TAX		I), PROCEED TOWARDS WIMPY, JOIN R56 AND INTO N2 JOINING ANE, DIRECT AND RETURN.	
12.3	2206LS22024E1	0053285 - DURBAN TO KOKSTAD			
				ST STREET, RIGHT INTO BROAD STREET, RIGHT INTO SMITH TO HOPE STREET, TURN RIGHT INTO DOWER STREET, KOKSTAD	
	NO PICKING OF	PASSENGERS ALONG THE WAY			
	TO APPROVED	TAXI RANK AT BROOK STREET (THEATRE LANE		ET (R56), JOIN N2, INTO SOUTHERN FREEWAY (M4) AND PROCEED NI.	
12.4	2206LS2206LS0	0053291 - DURBAN TO MOUNT FRERE			
	STREET, LEFT I			IT STREET, RIGHT INTO BROAD STREET, RIGHT INTO SMITH IT TO WIMPY AND JOIN N2, PROCEED TO MOUNT FRERE.	
	PROCEED TO A	PPROVED TAXI RANK IN BROOK STREET (THEA		6 AND INTO N2, JOINING SOUTHERN FREEWAY (M4) AND ND RETURN.	
12.5	2206LS2206LS0	0053292 - DURBAN TO MOUNT AYLIFF			
	STREET, LEFT I			T STREET, RIGHT INTO BROAD STREET, RIGHT INTO SMITH IT TO WIMPY AND BACK TO JOIN N2, PROCEED TO MOUNT AYLIFF.	
	PROCEED TO A	PPROVED TAXI RANK IN BROOK STREET (THEA	ARDS WIMPY, JOIN RE TRE LANE), DIRECT A	6 AND INTO N2, JOINING SOUTHERN FREEWAY (M4) AND ND RETURN	
12.6	2206LS2206LS0	0053294 - DURBAN TO MOUNT FLETCHER.			
				INTO WEST STREET, LEFT INTO RUSSELL STREET, LEFT JOIN N3 RIGHT TO WIMPY INTO KOKSTAD, CEDARVILLE MATATIELE INTO	
	NO PICKING UP	OF PASSENGERS ALONG THE WAY			
				NTO CEDARVILLE, INTO UMZIMKULU, INTO IXOPO TOWARDS OS APPROVED TAXI RANK IN THEATRE LANE, DIRECT AND	

		transport	GAZETTE
Q		Department:	LGKZNG18-2020-DEC
		Transport	REGION: ALL
	SUSTINUE SUST	Province of KwaZulu-Natal	nedion. All
12.7	2206LS2206LS0	0053297 - DURBAN TO KING WILLIAMSTOW	Ν
	SMITH STREET,	, LEFT INTO M4 / SOUTHERN FREEWAY, LE	TO THEATRE LANE, RIGHT INTO WEST STREET, RIGHT INTO BROAD STREET, RIGHT INTO TT INTO N2, TURN RIGHT TO WIMPY, INTO N2, PROCEED TO MT. AYLIFF, MT. FRERE, QUMBU, I, TURN RIGHT TO KOMGA, INTO KING WILLIAMSTOWN.
	NO PICKING OF	PASSENGERS ALONG THE WAY	
		2, TOWARDS WIMPY, JOIN R56 AND INTO N	TO KOMGA, INTO BUTTERWORTH, IDUTYWA, PROCEED TO MT. FRERE, AND INTO MT. 2 JOINING SOUTHERN FREEWAY (M4) AND PROCEED TO APPROVED TAXI RANK IN THEATRE
12.8	2206LS2206LS0	0053313 - DURBAN TO TSOLO.	
			STREET, SMITH STREET TURN RIGHT , JOIN SOUTH COAST N2, STRAIGHT TO PORT PASS MOUNT ALYIFF, MOUNT FRERE, QUMBU AND ENTER TSOLO AND RETURN (DROP
12.9	2206LS32001H1	0053301 - DURBAN TO PORT ELIZABETH	
	SMITH STREET,	, LEFT INTO M4 / SOUTHERN FREEWAY, LE	TO THEATRE LANE, RIGHT INTO WEST STREET, RIGHT INTO BROAD STREET, RIGHT INTO TT INTO N2, TURN LEFT JOIN R56, TURN RIGHT TO WIMPY AND JOIN N2, PROCEED TO MT. "A, IDUTYWA, BUTTERWORTH, EAST LONDON INTO PORT ELIZABETH
		OWARDS WIMPY, JOIN R56 AND INTO N2 JO	AST LONDON, INTO BUTTERWORTH, IDUTYWA, PROCEED TO MT. FRERE, INTO MT. AYLIFF DINING SOUTHERN FREEWAY (M4) AND PROCEED TO APPROVED TAXI RANK IN THEATRE
12.10	2206LS3202OR1	10053296 - DURBAN TO BUTTERWORTH	
	STREET, LEFT I		E LANE), RIGHT INTO WEST STREET, RIGHT INTO BROAD STREET, RIGHT INTO SMITH) N2, JOIN R56, TURN RIGHT TO WIMPY, JOIN N2, PASSING MT. AYLIFF, MR. FRERE, QUMBU, I.
	NO PICKING OF	PASSENGERS ALONG THE WAY	
			DUTYWA, INTO MT. FRERE, INTO MT. AYLIFF, JOIN N2, TOWARDS WIMPY, JOIN R56 AND INTO APPROVED TAXI RANK IN BROOK STREET (THEATRE LANE), DIRECT AND RETURN.
12.11	2206LS3202US1	0053283 - DURBAN TO UMTATA	
	STREET, LEFT I		E LANE), RIGHT INTO WEST STREET, RIGHT INTO BROAD STREET, RIGHT INTO SMITH EFT INTO N2, JOIN R56, TURN RIGHT TO WIMPY AND JOIN N2, PASSING MOUNT AYLIFF, ROAD UMTATA.
	NO PICKING OF	PASSENGERS ALONG THE WAY	
		ED TAXI RANK IN UMTATA, JOIN N2 INTO P PPROVED TAXI RANK AT BROOK STREET (DRT SHEPSTONE AND JOIN N2 INTO DURBAN JOINING SOUTHERN FREEWAY (M4) AND THEATRE LANE), DIRECT AND RETURN.
12.12	2206LS32030P1	0053305 - DURBAN TO QUMBU	
			D STREET, SMITH STREET, TURN RIGHT JOIN SOUTH COAST N2, STRAIGHT TO PORT MOUNT AYLIFF, MOUNT FRERE AND ENTER QUMBU TAXI RANK AND RETURN (DROP OFF
12.13	2206LS7201BZ1	0053303 - DURBAN TO BLOEMFONTEIN	
	STREET, LEFT I	NTO M4 / SOUTHERN FREEWAY, LEFT INTO	E LANE), RIGHT INTO WEST STREET, RIGHT INTO BROAD STREET, RIGHT INTO SMITH) N2, JOIN R56, TURN RIGHT TO WIMPY, JOIN N2, PASSING MT. AYLIFF, MT. FRERE, QUMBU, FIMUABA, JOIN N6, QUEENSTOWN INTO BLOEMFONTEIN
	AYLIFF AND JOI		EENSTOWN, JOIN N6, THEN JOIN R61, INTO MTATA, INTO MT. FRERE, PROCEED TO MT. O N2 JOINING SOUTHERN FREEWAY (M4) AND PROCEED TO APPROVED TAXI RANK IN

		transport Department: Transport Province of KwaZulu-Natal		GAZETTE LGKZNG18-2020-DEC REGION: ALL	
1)	Application Nur	nber: APP0126456	2)	Gazette Number: LGKZNG18-2020-DEC	
3)	Applicant: RS M ID NO. 65103155	ІВАТНА	4)	Applicant Address: 36 HARRISON-DRIVE GLEN-HILLS DURBAN NORTH 4051	
5)	Existing Licence ID NO. NOT APP	e Holder: NOT APPLICABLE PLICABLE	6)	Existing Licence Holder Address: NOT APPLICABLE	
7)		tion: NEW OPERATING LICENCE	8)	Operating Licence Number: NOTAVAILABLE	
9)	Vehicle Type: M		10)	1 X 14 (SEATED) + 0 (STANDING)	
11)	Region: DURBA	N CENTRAL	,		
12.1	FROM APPROVED TAXI RANK IN BROOK STREET, LEFT INTO THEATRE LANE, RIGHT INTO WEST STREET, RIGHT INTO BROAD STREET, RIGHT INTO SMITH STREET, LEFT INTO M4 / SOUTHERN FREEWAY, LEFT INTO N2, JOIN R56, TURN RIGHT TO WIMPY AND JOIN N2, PASSING MT. AYLIFF, MT. FRERE, QUMBU, TSOLO JUNCTION INTO MTATA, IDUTYWA, BUTTERWORTH, EAST LONDON.				
	NO PICKING UP	OF PASSENGERS ALONG THE WAY			
	N2 TOWARDS W DIRECT AND RE	/IMPY, JOIN R56 AND INTO N2 JOINING SOUTH TURN		H, IDUTYWA INTO MTATA, INTO MT. FRERE, INTO AYLIFF AND JOIN ND PROCEED TO APPROVED TAXI RANK IN THEATRE LANE,	
12.2	2206LS22019O1	0053288 - DURBAN TO MATATIELE			
	INBOUND: FROM APPROVED TAXI RANK IN BROOK STREET, LEFT INTO THEATRE LANE, RIGHT INTO WEST STREET, RIGHT INTO BROAD STREET, RIGHT INTO VICTORIA EMBANKMENT, LEFT M4, LEFT INTO N2 AGAIN JOINING R56, RIGHT TO WIMPY, PROCEED TO KOKSTAD (HOPE STREET), LEFT INTO MATATIELE TAXI RANK.				
	NO PICKING OF	PASSENGERS ALONG THE WAY			
		ED TAXI RANK IN MATATIELE, PROCEED TO KO EEWAY (M4) AND PROCEED TO APPROVED TA		T), PROCEED TOWARDS WIMPY, JOIN R56 AND INTO N2 JOINING LANE, DIRECT AND RETURN.	
12.3	2206LS22024E10	0053285 - DURBAN TO KOKSTAD			
				ST STREET, RIGHT INTO BROAD STREET, RIGHT INTO SMITH TO HOPE STREET, TURN RIGHT INTO DOWER STREET, KOKSTAD	
	NO PICKING OF	PASSENGERS ALONG THE WAY			
	TO APPROVED	TAXI RANK AT BROOK STREET (THEATRE LAN		ET (R56), JOIN N2, INTO SOUTHERN FREEWAY (M4) AND PROCEED RN.	
12.4	2206LS2206LS00	0053291 - DURBAN TO MOUNT FRERE			
	STREET, LEFT I	ED TAXI RANK IN BROOK STREET (THEATRE L NTO M4 / SOUTHERN FREEWAY, LEFT INTO N2	ANE), RIGHT INTO WES 2, JOIN R56, TURN RIGI	BT STREET, RIGHT INTO BROAD STREET, RIGHT INTO SMITH IT TO WIMPY AND JOIN N2, PROCEED TO MOUNT FRERE.	
	PROCEED TO A	PPROVED TAXI RANK IN BROOK STREET (THE		56 AND INTO N2, JOINING SOUTHERN FREEWAY (M4) AND AND RETURN.	
12.5	2206LS2206LS00	0053292 - DURBAN TO MOUNT AYLIFF			
	STREET, LEFT I	ED TAXI RANK IN BROOK STREET (THEATRE L NTO M4 / SOUTHERN FREEWAY, LEFT INTO N2 OF PASSENGERS ALONG THE WAY	ANE), RIGHT INTO WES 2, JOIN R56, TURN RIGI	ST STREET, RIGHT INTO BROAD STREET, RIGHT INTO SMITH HT TO WIMPY AND BACK TO JOIN N2, PROCEED TO MOUNT AYLIFF.	
	PROCEED TO A	PPROVED TAXI RANK IN BROOK STREET (THE		56 AND INTO N2, JOINING SOUTHERN FREEWAY (M4) AND NND RETURN	
12.6	2206LS2206LS00	0053294 - DURBAN TO MOUNT FLETCHER.			
				TINTO WEST STREET, LEFT INTO RUSSELL STREET, LEFT JOIN N3 RIGHT TO WIMPY INTO KOKSTAD, CEDARVILLE MATATIELE INTO	
	NO PICKING UP	OF PASSENGERS ALONG THE WAY			
				INTO CEDARVILLE, INTO UMZIMKULU, INTO IXOPO TOWARDS DS APPROVED TAXI RANK IN THEATRE LANE, DIRECT AND	

		transport	GAZETTE
23		Department:	
1		Transport	LGKZNG18-2020-DEC
	ANDUMUME SALVE	Province of KwaZulu-Natal	REGION: ALL
12.7	2206LS2206LS0	0053297 - DURBAN TO KING WILLIAMSTOWN	
	SMITH STREET,	, LEFT INTO M4 / SOUTHERN FREEWAY, LEF	D THEATRE LANE, RIGHT INTO WEST STREET, RIGHT INTO BROAD STREET, RIGHT INTO T INTO N2, TURN RIGHT TO WIMPY, INTO N2, PROCEED TO MT. AYLIFF, MT. FRERE, QUMBU, TURN RIGHT TO KOMGA, INTO KING WILLIAMSTOWN.
	NO PICKING OF	PASSENGERS ALONG THE WAY	
		2, TOWARDS WIMPY, JOIN R56 AND INTO N2	D KOMGA, INTO BUTTERWORTH, IDUTYWA, PROCEED TO MT. FRERE, AND INTO MT. JOINING SOUTHERN FREEWAY (M4) AND PROCEED TO APPROVED TAXI RANK IN THEATRE
12.8	2206LS2206LS0	0053313 - DURBAN TO TSOLO.	
			STREET, SMITH STREET TURN RIGHT , JOIN SOUTH COAST N2, STRAIGHT TO PORT PASS MOUNT ALYIFF, MOUNT FRERE, QUMBU AND ENTER TSOLO AND RETURN (DROP
12.9	2206LS32001H1	0053301 - DURBAN TO PORT ELIZABETH	
	SMITH STREET,	, LEFT INTO M4 / SOUTHERN FREEWAY, LEF	D THEATRE LANE, RIGHT INTO WEST STREET, RIGHT INTO BROAD STREET, RIGHT INTO T INTO N2, TURN LEFT JOIN R56, TURN RIGHT TO WIMPY AND JOIN N2, PROCEED TO MT. A, IDUTYWA, BUTTERWORTH, EAST LONDON INTO PORT ELIZABETH
		OWARDS WIMPY, JOIN R56 AND INTO N2 JO	ST LONDON, INTO BUTTERWORTH, IDUTYWA, PROCEED TO MT. FRERE, INTO MT. AYLIFF NING SOUTHERN FREEWAY (M4) AND PROCEED TO APPROVED TAXI RANK IN THEATRE
12.10	2206LS3202OR1	10053296 - DURBAN TO BUTTERWORTH	
	STREET, LEFT I		LANE), RIGHT INTO WEST STREET, RIGHT INTO BROAD STREET, RIGHT INTO SMITH N2, JOIN R56, TURN RIGHT TO WIMPY, JOIN N2, PASSING MT. AYLIFF, MR. FRERE, QUMBU,
	NO PICKING OF	PASSENGERS ALONG THE WAY	
			JTYWA, INTO MT. FRERE, INTO MT. AYLIFF, JOIN N2, TOWARDS WIMPY, JOIN R56 AND INTO APPROVED TAXI RANK IN BROOK STREET (THEATRE LANE), DIRECT AND RETURN.
12.11	2206LS3202US1	0053283 - DURBAN TO UMTATA	
	STREET, LEFT I		: LANE), RIGHT INTO WEST STREET, RIGHT INTO BROAD STREET, RIGHT INTO SMITH FT INTO N2, JOIN R56, TURN RIGHT TO WIMPY AND JOIN N2, PASSING MOUNT AYLIFF, DAD UMTATA.
	NO PICKING OF	PASSENGERS ALONG THE WAY	
		ED TAXI RANK IN UMTATA, JOIN N2 INTO PO PPROVED TAXI RANK AT BROOK STREET (T	RT SHEPSTONE AND JOIN N2 INTO DURBAN JOINING SOUTHERN FREEWAY (M4) AND HEATRE LANE), DIRECT AND RETURN.
12.12	2206LS32030P1	0053305 - DURBAN TO QUMBU	
			STREET, SMITH STREET, TURN RIGHT JOIN SOUTH COAST N2, STRAIGHT TO PORT MOUNT AYLIFF, MOUNT FRERE AND ENTER QUMBU TAXI RANK AND RETURN (DROP OFF
12.13	2206LS7201BZ1	0053303 - DURBAN TO BLOEMFONTEIN	
	STREET, LEFT I	NTO M4 / SOUTHERN FREEWAY, LEFT INTO	LANE), RIGHT INTO WEST STREET, RIGHT INTO BROAD STREET, RIGHT INTO SMITH N2, JOIN R56, TURN RIGHT TO WIMPY, JOIN N2, PASSING MT. AYLIFF, MT. FRERE, QUMBU, IMUABA, JOIN N6, QUEENSTOWN INTO BLOEMFONTEIN
	AYLIFF AND JOI		EENSTOWN, JOIN N6, THEN JOIN R61, INTO MTATA, INTO MT. FRERE, PROCEED TO MT. D N2 JOINING SOUTHERN FREEWAY (M4) AND PROCEED TO APPROVED TAXI RANK IN

		transport Department: Transport Province of KwaZulu-Natal		GAZETTE LGKZNG18-2020-DEC REGION: ALL	
1)	Application Nur	nber: APP0126458	2)	Gazette Number: LGKZNG18-2020-DEC	
3)	Applicant: RS M ID NO. 6510315 Association: BE		4)	Applicant Address: 36 HARRISON-DRIVE GLEN-HILLS DURBAN NORTH 4051	
5)	Existing Licenc ID NO. NOT APP	e Holder: NOT APPLICABLE PLICABLE	6)	Existing Licence Holder Address: NOT APPLICABLE	
7)			8)	Operating Licence Number: NOTAVAILABLE	
9)	Vehicle Type: M		10)	1 X 15 (SEATED) + 0 (STANDING)	
11)	Region: DURBA	IN CENTRAL			
12.1	FROM APPROVI SMITH STREET, FRERE, QUMBU	LEFT INTO M4 / SOUTHERN FREEWAY, LEFT INTO I, TSOLO JUNCTION INTO MTATA, IDUTYWA, BUTTE	N2, JOIN R56, TUR	INTO WEST STREET, RIGHT INTO BROAD STREET, RIGHT INTO N RIGHT TO WIMPY AND JOIN N2, PASSING MT. AYLIFF, MT. DNDON.	
	NO PICKING UP	OF PASSENGERS ALONG THE WAY			
	N2 TOWARDS V DIRECT AND RE	VIMPY, JOIN R56 AND INTO N2 JOINING SOUTHERN TURN		H, IDUTYWA INTO MTATA, INTO MT. FRERE, INTO AYLIFF AND JOIN ID PROCEED TO APPROVED TAXI RANK IN THEATRE LANE,	
12.2	2206LS22019O1	0053288 - DURBAN TO MATATIELE			
		ANKMENT, LEFT M4, LEFT INTO N2 AGAIN JOINING F		INTO WEST STREET, RIGHT INTO BROAD STREET, RIGHT INTO IPY, PROCEED TO KOKSTAD (HOPE STREET), LEFT INTO	
	NO PICKING OF	PASSENGERS ALONG THE WAY			
		ED TAXI RANK IN MATATIELE, PROCEED TO KOKST EEWAY (M4) AND PROCEED TO APPROVED TAXI RA		I), PROCEED TOWARDS WIMPY, JOIN R56 AND INTO N2 JOINING ANE, DIRECT AND RETURN.	
12.3	2206LS22024E1	0053285 - DURBAN TO KOKSTAD			
				T STREET, RIGHT INTO BROAD STREET, RIGHT INTO SMITH TO HOPE STREET, TURN RIGHT INTO DOWER STREET, KOKSTAD	
	NO PICKING OF	PASSENGERS ALONG THE WAY			
	TO APPROVED	TAXI RANK AT BROOK STREET (THEATRE LANE), D		ET (R56), JOIN N2, INTO SOUTHERN FREEWAY (M4) AND PROCEED NI.	
12.4	2206LS2206LS0	0053291 - DURBAN TO MOUNT FRERE			
	STREET, LEFT I			T STREET, RIGHT INTO BROAD STREET, RIGHT INTO SMITH IT TO WIMPY AND JOIN N2, PROCEED TO MOUNT FRERE.	
	PROCEED TO A	PPROVED TAXI RANK IN BROOK STREET (THEATRI		6 AND INTO N2, JOINING SOUTHERN FREEWAY (M4) AND ND RETURN.	
12.5	2206LS2206LS0	0053292 - DURBAN TO MOUNT AYLIFF			
	STREET, LEFT I			T STREET, RIGHT INTO BROAD STREET, RIGHT INTO SMITH IT TO WIMPY AND BACK TO JOIN N2, PROCEED TO MOUNT AYLIFF.	
12.6	PROCEED TO A	ED TAXI RANK IN MOUNT AYLIFF, JOIN N2 TOWARD PPROVED TAXI RANK IN BROOK STREET (THEATRI 2053294 - DURBAN TO MOUNT FLETCHER.		6 AND INTO N2, JOINING SOUTHERN FREEWAY (M4) AND ND RETURN	
	INBOUND: FROM	M APPROVED TAXI RANK IN BROOK STREET (THEA		INTO WEST STREET, LEFT INTO RUSSELL STREET, LEFT JOIN N3 RIGHT TO WIMPY INTO KOKSTAD, CEDARVILLE MATATIELE INTO	
	NO PICKING UP	OF PASSENGERS ALONG THE WAY			
	OUTBOUND: FROM APPROVED TAXI RANK IN MOUNT FLETCHER, INTO MATATIELE, INTO CEDARVILLE, INTO UMZIMKULU, INTO IXOPO TOWARDS RICHMOND, JOIN R56 AND INTO N3, INTO RUSSELL STREET AND PROCEED TOWARDS APPROVED TAXI RANK IN THEATRE LANE, DIRECT AND RETURN.				

		transport	GAZETTE
235		Department:	
1		Transport	LGKZNG18-2020-DEC
	ANSWERINE SALINE	Province of KwaZulu-Natal	REGION: ALL
12.7	2206LS2206LS00	0053297 - DURBAN TO KING WILLIAMSTOWN	í l
	SMITH STREET,	LEFT INTO M4 / SOUTHERN FREEWAY, LEF	O THEATRE LANE, RIGHT INTO WEST STREET, RIGHT INTO BROAD STREET, RIGHT INTO T INTO N2, TURN RIGHT TO WIMPY, INTO N2, PROCEED TO MT. AYLIFF, MT. FRERE, QUMBU, TURN RIGHT TO KOMGA, INTO KING WILLIAMSTOWN.
	NO PICKING OF	PASSENGERS ALONG THE WAY	
		2, TOWARDS WIMPY, JOIN R56 AND INTO N2	O KOMGA, INTO BUTTERWORTH, IDUTYWA, PROCEED TO MT. FRERE, AND INTO MT. JOINING SOUTHERN FREEWAY (M4) AND PROCEED TO APPROVED TAXI RANK IN THEATRE
12.8	2206LS2206LS00	0053313 - DURBAN TO TSOLO.	
			STREET, SMITH STREET TURN RIGHT , JOIN SOUTH COAST N2, STRAIGHT TO PORT PASS MOUNT ALYIFF, MOUNT FRERE, QUMBU AND ENTER TSOLO AND RETURN (DROP
12.9	2206LS32001H10	0053301 - DURBAN TO PORT ELIZABETH	
	SMITH STREET,	LEFT INTO M4 / SOUTHERN FREEWAY, LEF	O THEATRE LANE, RIGHT INTO WEST STREET, RIGHT INTO BROAD STREET, RIGHT INTO T INTO N2, TURN LEFT JOIN R56, TURN RIGHT TO WIMPY AND JOIN N2, PROCEED TO MT. A, IDUTYWA, BUTTERWORTH, EAST LONDON INTO PORT ELIZABETH
		OWARDS WIMPY, JOIN R56 AND INTO N2 JO	ST LONDON, INTO BUTTERWORTH, IDUTYWA, PROCEED TO MT. FRERE, INTO MT. AYLIFF INING SOUTHERN FREEWAY (M4) AND PROCEED TO APPROVED TAXI RANK IN THEATRE
12.10	2206LS3202OR1	0053296 - DURBAN TO BUTTERWORTH	
	STREET, LEFT II		E LANE), RIGHT INTO WEST STREET, RIGHT INTO BROAD STREET, RIGHT INTO SMITH N2, JOIN R56, TURN RIGHT TO WIMPY, JOIN N2, PASSING MT. AYLIFF, MR. FRERE, QUMBU,
	NO PICKING OF	PASSENGERS ALONG THE WAY	
			UTYWA, INTO MT. FRERE, INTO MT. AYLIFF, JOIN N2, TOWARDS WIMPY, JOIN R56 AND INTO APPROVED TAXI RANK IN BROOK STREET (THEATRE LANE), DIRECT AND RETURN.
12.11	2206LS3202US1	0053283 - DURBAN TO UMTATA	
	STREET, LEFT II		ELANE), RIGHT INTO WEST STREET, RIGHT INTO BROAD STREET, RIGHT INTO SMITH FT INTO N2, JOIN R56, TURN RIGHT TO WIMPY AND JOIN N2, PASSING MOUNT AYLIFF, OAD UMTATA.
	NO PICKING OF	PASSENGERS ALONG THE WAY	
		ED TAXI RANK IN UMTATA, JOIN N2 INTO PC PPROVED TAXI RANK AT BROOK STREET (1	RT SHEPSTONE AND JOIN N2 INTO DURBAN JOINING SOUTHERN FREEWAY (M4) AND HEATRE LANE), DIRECT AND RETURN.
12.12	2206LS32030P10	0053305 - DURBAN TO QUMBU	
			STREET, SMITH STREET, TURN RIGHT JOIN SOUTH COAST N2, STRAIGHT TO PORT MOUNT AYLIFF, MOUNT FRERE AND ENTER QUMBU TAXI RANK AND RETURN (DROP OFF
12.13	2206LS7201BZ10	0053303 - DURBAN TO BLOEMFONTEIN	
	STREET, LEFT II	NTO M4 / SOUTHERN FREEWAY, LEFT INTO	ELANE), RIGHT INTO WEST STREET, RIGHT INTO BROAD STREET, RIGHT INTO SMITH N2, JOIN R56, TURN RIGHT TO WIMPY, JOIN N2, PASSING MT. AYLIFF, MT. FRERE, QUMBU, IMUABA, JOIN N6, QUEENSTOWN INTO BLOEMFONTEIN
	AYLIFF AND JOI		EENSTOWN, JOIN N6, THEN JOIN R61, INTO MTATA, INTO MT. FRERE, PROCEED TO MT. D N2 JOINING SOUTHERN FREEWAY (M4) AND PROCEED TO APPROVED TAXI RANK IN

		transport Department: Transport Province of KwaZulu-Natal		GAZETTE LGKZNG18-2020-DEC REGION: ALL	
1)	Application Nur	nber: APP0126459	2)	Gazette Number: LGKZNG18-2020-DEC	
3)	Applicant: RS M ID NO. 65103155	ІВАТНА	4)	Applicant Address: 36 HARRISON-DRIVE GLEN-HILLS DURBAN NORTH 4051	
5)	Existing Licence ID NO. NOT APP	e Holder: NOT APPLICABLE PLICABLE	6)	Existing Licence Holder Address: NOT APPLICABLE	
7)			8)	Operating Licence Number: NOTAVAILABLE	
9)	Vehicle Type: M		10)	1 X 14 (SEATED) + 0 (STANDING)	
11)	Region: DURBA	IN CENTRAL	,		
12.1	FROM APPROVE SMITH STREET, FRERE, QUMBU	LEFT INTO M4 / SOUTHERN FREEWAY, LEFT II I, TSOLO JUNCTION INTO MTATA, IDUTYWA, BU	NTO N2, JOIN R56, TUF	INTO WEST STREET, RIGHT INTO BROAD STREET, RIGHT INTO RN RIGHT TO WIMPY AND JOIN N2, PASSING MT. AYLIFF, MT. ONDON.	
	NO PICKING UP	OF PASSENGERS ALONG THE WAY			
	N2 TOWARDS W DIRECT AND RE	VIMPY, JOIN R56 AND INTO N2 JOINING SOUTH		H, IDUTYWA INTO MTATA, INTO MT. FRERE, INTO AYLIFF AND JOIN ND PROCEED TO APPROVED TAXI RANK IN THEATRE LANE,	
12.2	2206LS22019O1	0053288 - DURBAN TO MATATIELE			
		ANKMENT, LEFT M4, LEFT INTO N2 AGAIN JOINI		INTO WEST STREET, RIGHT INTO BROAD STREET, RIGHT INTO MPY, PROCEED TO KOKSTAD (HOPE STREET), LEFT INTO	
	NO PICKING OF	PASSENGERS ALONG THE WAY			
		ED TAXI RANK IN MATATIELE, PROCEED TO KO EEWAY (M4) AND PROCEED TO APPROVED TA		T), PROCEED TOWARDS WIMPY, JOIN R56 AND INTO N2 JOINING LANE, DIRECT AND RETURN.	
12.3	2206LS22024E10	0053285 - DURBAN TO KOKSTAD			
				ST STREET, RIGHT INTO BROAD STREET, RIGHT INTO SMITH TO HOPE STREET, TURN RIGHT INTO DOWER STREET, KOKSTAD	
	NO PICKING OF	PASSENGERS ALONG THE WAY			
	TO APPROVED	TAXI RANK AT BROOK STREET (THEATRE LAN		ET (R56), JOIN N2, INTO SOUTHERN FREEWAY (M4) AND PROCEED RN.	
12.4	2206LS2206LS00	0053291 - DURBAN TO MOUNT FRERE			
	STREET, LEFT I			ST STREET, RIGHT INTO BROAD STREET, RIGHT INTO SMITH HT TO WIMPY AND JOIN N2, PROCEED TO MOUNT FRERE.	
	PROCEED TO A	PPROVED TAXI RANK IN BROOK STREET (THE		56 AND INTO N2, JOINING SOUTHERN FREEWAY (M4) AND AND RETURN.	
12.5	2206LS2206LS00	0053292 - DURBAN TO MOUNT AYLIFF			
	STREET, LEFT I			ST STREET, RIGHT INTO BROAD STREET, RIGHT INTO SMITH HT TO WIMPY AND BACK TO JOIN N2, PROCEED TO MOUNT AYLIFF.	
10.6	PROCEED TO A	ED TAXI RANK IN MOUNT AYLIFF, JOIN N2 TOW PPROVED TAXI RANK IN BROOK STREET (THE 0053294 - DURBAN TO MOUNT FLETCHER.		56 AND INTO N2, JOINING SOUTHERN FREEWAY (M4) AND AND RETURN	
12.6	INBOUND: FROM	M APPROVED TAXI RANK IN BROOK STREET (T		TINTO WEST STREET, LEFT INTO RUSSELL STREET, LEFT JOIN N3 RIGHT TO WIMPY INTO KOKSTAD, CEDARVILLE MATATIELE INTO	
	NO PICKING UP	OF PASSENGERS ALONG THE WAY			
	OUTBOUND: FROM APPROVED TAXI RANK IN MOUNT FLETCHER, INTO MATATIELE, INTO CEDARVILLE, INTO UMZIMKULU, INTO IXOPO TOWARDS RICHMOND, JOIN R56 AND INTO N3, INTO RUSSELL STREET AND PROCEED TOWARDS APPROVED TAXI RANK IN THEATRE LANE, DIRECT AND RETURN.				

		transport Department:	GAZETTE LGKZNG18-2020-DEC
R	ANNUAL SALVE	Transport Province of KwaZulu-Natal	REGION: ALL
12.7	2206LS2206LS00	0053297 - DURBAN TO KING WILLIAMSTOW	<i>I</i> N
	SMITH STREET,	LEFT INTO M4 / SOUTHERN FREEWAY, LE	ITO THEATRE LANE, RIGHT INTO WEST STREET, RIGHT INTO BROAD STREET, RIGHT INTO FT INTO N2, TURN RIGHT TO WIMPY, INTO N2, PROCEED TO MT. AYLIFF, MT. FRERE, QUMBU, H, TURN RIGHT TO KOMGA, INTO KING WILLIAMSTOWN.
	NO PICKING OF	PASSENGERS ALONG THE WAY	
		, TOWARDS WIMPY, JOIN R56 AND INTO N	TO KOMGA, INTO BUTTERWORTH, IDUTYWA, PROCEED TO MT. FRERE, AND INTO MT. 12 JOINING SOUTHERN FREEWAY (M4) AND PROCEED TO APPROVED TAXI RANK IN THEATRE
12.8	2206LS2206LS00	0053313 - DURBAN TO TSOLO.	
			D STREET, SMITH STREET TURN RIGHT , JOIN SOUTH COAST N2, STRAIGHT TO PORT T PASS MOUNT ALYIFF, MOUNT FRERE, QUMBU AND ENTER TSOLO AND RETURN (DROP
12.9		0053301 - DURBAN TO PORT ELIZABETH	
	SMITH STREET,	LEFT INTO M4 / SOUTHERN FREEWAY, LE	ITO THEATRE LANE, RIGHT INTO WEST STREET, RIGHT INTO BROAD STREET, RIGHT INTO FT INTO N2, TURN LEFT JOIN R56, TURN RIGHT TO WIMPY AND JOIN N2, PROCEED TO MT. TA, IDUTYWA, BUTTERWORTH, EAST LONDON INTO PORT ELIZABETH
		OWARDS WIMPY, JOIN R56 AND INTO N2 J	EAST LONDON, INTO BUTTERWORTH, IDUTYWA, PROCEED TO MT. FRERE, INTO MT. AYLIFF OINING SOUTHERN FREEWAY (M4) AND PROCEED TO APPROVED TAXI RANK IN THEATRE
12.10	2206LS3202OR1	0053296 - DURBAN TO BUTTERWORTH	
	STREET, LEFT II		RE LANE), RIGHT INTO WEST STREET, RIGHT INTO BROAD STREET, RIGHT INTO SMITH O N2, JOIN R56, TURN RIGHT TO WIMPY, JOIN N2, PASSING MT. AYLIFF, MR. FRERE, QUMBU, H.
	NO PICKING OF	PASSENGERS ALONG THE WAY	
			DUTYWA, INTO MT. FRERE, INTO MT. AYLIFF, JOIN N2, TOWARDS WIMPY, JOIN R56 AND INTO D APPROVED TAXI RANK IN BROOK STREET (THEATRE LANE), DIRECT AND RETURN.
12.11	2206LS3202US1	0053283 - DURBAN TO UMTATA	
	STREET, LEFT II		RE LANE), RIGHT INTO WEST STREET, RIGHT INTO BROAD STREET, RIGHT INTO SMITH .EFT INTO N2, JOIN R56, TURN RIGHT TO WIMPY AND JOIN N2, PASSING MOUNT AYLIFF, ROAD UMTATA.
	NO PICKING OF	PASSENGERS ALONG THE WAY	
		ED TAXI RANK IN UMTATA, JOIN N2 INTO P PPROVED TAXI RANK AT BROOK STREET	ORT SHEPSTONE AND JOIN N2 INTO DURBAN JOINING SOUTHERN FREEWAY (M4) AND (THEATRE LANE), DIRECT AND RETURN.
12.12	2206LS32030P10	0053305 - DURBAN TO QUMBU	
			D STREET, SMITH STREET, TURN RIGHT JOIN SOUTH COAST N2, STRAIGHT TO PORT T MOUNT AYLIFF, MOUNT FRERE AND ENTER QUMBU TAXI RANK AND RETURN (DROP OFF
12.13	2206LS7201BZ10	0053303 - DURBAN TO BLOEMFONTEIN	
	STREET, LEFT II	NTO M4 / SOUTHERN FREEWAY, LEFT INT	RE LANE), RIGHT INTO WEST STREET, RIGHT INTO BROAD STREET, RIGHT INTO SMITH O N2, JOIN R56, TURN RIGHT TO WIMPY, JOIN N2, PASSING MT. AYLIFF, MT. FRERE, QUMBU, DFIMUABA, JOIN N6, QUEENSTOWN INTO BLOEMFONTEIN
	AYLIFF AND JOI		UEENSTOWN, JOIN N6, THEN JOIN R61, INTO MTATA, INTO MT. FRERE, PROCEED TO MT. TO N2 JOINING SOUTHERN FREEWAY (M4) AND PROCEED TO APPROVED TAXI RANK IN

	transport Department: Transport Province of KwaZulu-Natal		GAZETTE LGKZNG18-2020-DEC REGION: ALL
1)	Application Number: APP0126463	2)	Gazette Number: LGKZNG18-2020-DEC
3)	Applicant: □ PRANZO'S INVESTMENTS GROUP PTY LTD ID NO. 2013/092880/07 Association: NOT AVAILABLE	4)	Applicant Address: P O BOX 3518 DURBAN 4000
5)	Existing Licence Holder: NOT APPLICABLE ID NO. NOT APPLICABLE	6)	Existing Licence Holder Address: NOT APPLICABLE
7)	Type of application: NEW OPERATING LICENCE	8)	Operating Licence Number: LGKZN1301000008
9)	Vehicle Type: BUS	10)	1 X 36+ (SEATED) + 0 (STANDING)
11)	Region: DURBAN CENTRAL		
12.1	FROM DURBAN STATION BUS TERMINAL PROCEED TO MASABALALA YEI DAVID WEBSTER LUTHULI STREET, WHICH EMERGES AT N3.PROCEEDS EMERGES AT CHIEF ALBERT LUTHULI,AND RETURN RIGHT AT THE ROB BORSHOFF STREET WHICH EMERGES AT CHATTERTON RD, WHICH PRO TURN TO JOE SLOVO STREET, PROCEEDING TO SARATOGA AVENUE. TI GEORGE STREET, TURNING RIGHT AT LILLIAN NGOYI STREET.PRECEDI TO JOE SLOVO STREET.PROCEED TO HOUGHTON DRIVE WHICH EMERGE PROCEEDING TO BEN SCHOEMAN FREEWAY.PROCEED TO NI WHICH EI STREET CONTINUE, TURN RIGHT AT SCHIEDING STREET AND TURN LEF FOR THE RETURN TRIPS.	STRAIGHT OT TO BURG DCEEDS TO URN AT WO E STRAIGHT GES AT M1 / MERGES AT	TO PIETERMARITZBURG, TURNING AT ALAN PATON RD, WHICH GER STREET, AND PROCEEDS STRAIGHT DOWN TURNING LEFT TO N3, WHICH PROCEED STRAIGHT UNTIL HEIDELBERG RD, AND LMARANS STREET TO PARK STATION, PROCEED TO KING COMMISSIONER STREET AT ALBERTINA SISULU STREET TURN ND PROCEED TO N1 CONTINUE STRAIGHT TO PRETORIA T KAOSI MAPURA STREET, AND TURN RIGHT TO JEFF MASEMOLA

	transport Department: Transport Province of KwaZulu-Natal		GAZETTE LGKZNG18-2020-DEC REGION: ALL
1)	Application Number: APP0126464	2)	Gazette Number: LGKZNG18-2020-DEC
3)	Applicant: □ PRANZO'S INVESTMENTS GROUP PTY LTD ID NO. 2013/092880/07 Association: NOT AVAILABLE	4)	Applicant Address: P O BOX 3518 DURBAN 4000
5)	Existing Licence Holder: NOT APPLICABLE ID NO. NOT APPLICABLE	6)	Existing Licence Holder Address: NOT APPLICABLE
7)	Type of application: NEW OPERATING LICENCE	8)	Operating Licence Number: LGKZN1301000003
9)	Vehicle Type: BUS	10)	1 X 36+ (SEATED) + 0 (STANDING)
11)	Region: DURBAN CENTRAL		
12.1	FROM DURBAN STATION BUS TERMINAL PROCEED TO MASABALALA Y DAVID WEBSTER LUTHULI STREET, WHICH EMERGES AT N3.PROCEED EMERGES AT CHIEF ALBERT LUTHULI,AND RETURN RIGHT AT THE ROU BORSHOFF STREET WHICH EMERGES AT CHATTERTON RD, WHICH PF TURN TO JOE SLOVO STREET, PROCEEDING TO SARATOGA AVENUE. ' GEORGE STREET, TURNING RIGHT AT LILLIAN NGOYI STREET.PRECEI TO JOE SLOVO STREET.PROCEED TO HOUGHTON DRIVE WHICH EMER PROCEEDING TO BEN SCHOEMAN FREEWAY.PROCEED TO N1 WHICH I STREET CONTINUE, TURN RIGHT AT SCHIEDING STREET AND TURN LE FOR THE RETURN TRIPS.	S STRAIGHT BOT TO BURG ROCEEDS TO TURN AT WO DE STRAIGHT RGES AT M1 A EMERGES AT	TO PIETERMARITZBURG, TURNING AT ALAN PATON RD, WHICH EER STREET, AND PROCEEDS STRAIGHT DOWN TURNING LEFT TO NS, WHICH PROCEED STRAIGHT UNTIL HEIDELBERG RD, AND LMARANS STREET TO PARK STATION, PROCEED TO KING COMMISSIONER STREET AT ALBERTINA SISULU STREET TURN IND PROCEED TO N1 CONTINUE STRAIGHT TO PRETORIA KAOSI MAPURA STREET, AND TURN RIGHT TO JEFF MASEMOLA

		transport Department: Transport Province of KwaZulu-Natal		GAZETTE LGKZNG18-2020-DEC REGION: ALL
1)	Application Num	ber: APP0126465	2)	Gazette Number: LGKZNG18-2020-DEC
3)	Applicant: PR. ID NO. 2013/0928 Association: NC		4)	Applicant Address: P O BOX 3518 DURBAN 4000
5)	Existing Licence ID NO. NOT APP	Holder: NOT APPLICABLE LICABLE	6)	Existing Licence Holder Address: NOT APPLICABLE
7)	Type of applicat	ion: NEW OPERATING LICENCE	8)	Operating Licence Number: LGKZN1301000005
9)	Vehicle Type: Bl	SL	10)	1 X 36+ (SEATED) + 0 (STANDING)
11)	Region: DURBA	N CENTRAL		
12.1	DAVID WEBSTEF EMERGES AT CH TO BORSHOFF S TURN TO JOE SL GEORGE STREE TO JOE SLOVO S PROCEEDING TO	A LUTHULI STREET, WHICH EMERGES AT N3.PROCEI HEF ALBERT LUTHULI, AND RETURN RIGHT AT THE I STREET WHICH EMERGES AT CHATTERTON RD ,WHI OVO STREET, PROCEEDING TO SARATOGA AVENUI T, TURNING RIGHT AT LILLIAN NGOYI STREET. PRO STREET.PROCEED TO HOUGHTON DRIVE WHICH EM D BEN SCHOEMAN FREEWAY.PROCEED TO N1 WHIC UE, TURN RIGHT AT SCHIEDING STREET AND TURN	EDS STRAIGHT ROBOT TO BUR ICH PROCEEDS E. TURN AT WOI ICEED STRAIGH IERGES AT M1 A CH EMERGES AT	URN LEFT TO BRAM FISHER STREET, PROCEED STRAIGHT TO TO PIETERMARITZBURG, TURNING AT ALAN PATON RD, WHICH GER STREET, AND PROCEEDS STRAIGHT DOWN TURNING LEFT TO N3, WHICH PROCEED STRAIGHT UNTIL HEIDELBERG RD, AND MARANS STREET TO PARK STATION, PROCEED TO KING T COMMISSIONER STREET AT ALBERTINA SISULU STREET TURN ND PROCEED TO N1 CONTINUE STRAIGHT TO PRETORIA KAOSI MAPURA STREET, AND TURN RIGHT TO JEFF MASEMOLA AY STREET TO PRETORIA STATION. SAME ROUTE WILL APPLY

	transport Department: Transport Province of KwaZulu-Natal		GAZETTE LGKZNG18-2020-DEC REGION: ALL
1)	Application Number: APP0126466	2)	Gazette Number: LGKZNG18-2020-DEC
3)	Applicant: PRANZO'S INVESTMENTS GROUP PTY LTD ID NO. 2013/092880/07 Association: NOT AVAILABLE	4)	Applicant Address: P O BOX 3518 DURBAN 4000
5)	Existing Licence Holder: NOT APPLICABLE ID NO. NOT APPLICABLE	6)	Existing Licence Holder Address: NOT APPLICABLE
7)	Type of application: NEW OPERATING LICENCE	8)	Operating Licence Number: LGKZN1301000006
9)	Vehicle Type: BUS	10)	1 X 36+ (SEATED) + 0 (STANDING)
11)	Region: DURBAN CENTRAL		
12.1	FROM DURBAN STATION BUS TERMINAL PROCEED TO MASABALALA YE DAVID WEBSTER LUTHULI STREET, WHICH EMERGES AT N3. PROCEEDS EMERGES AT CHIEF ALBERT LUTHULI,AND RETURN RIGHT AT THE ROB BORSHOFF STREET WHICH EMERGES AT CHATTERTON RD, WHICH PRO TURN TO JOE SLOVO STREET, PROCEEDING TO SARATOGA AVENUE. T GEORGE STREET, TURNING RIGHT AT LILLIAN NGOYI STREET.PRECED TO JOE SLOVO STREET, PROCEED TO HOUGHTON DRIVE WHICH EMER PROCEEDING TO BEN SCHOEMAN FREEWAY, PROCEED TO NI WHICH E STREET CONTINUE, TURN RIGHT AT SCHIEDING STREET AND TURN LEI FOR THE RETURN TRIPS.	S STRAIGHT BOT TO BURG OCEEDS TO TURN AT WO DE STRAIGHT RGES AT M1 7 EMERGES AT	TO PIETERMARITZBURG, TURNING AT ALAN PATON RD, WHICH SER STREET, AND PROCEEDS STRAIGHT DOWN TURNING LEFT TO N3, WHICH PROCEED STRAIGHT UNTIL HEIDELBERG RD, AND LMARANS STREET TO PARK STATION, PROCEED TO KING COMMISSIONER STREET AT ALBERTINA SISULU STREET TURN AND PROCEED TO N1 CONTINUE STRAIGHT TO PRETORIA T KAOSI MAPURA STREET, AND TURN RIGHT TO JEFF MASEMOLA


		transport Department: Transport Province of KwaZulu-Natal		GAZETTE LGKZNG18-2020-DEC REGION: ALL
1)	Application Nun	nber: APP0126467	2)	Gazette Number: LGKZNG18-2020-DEC
3)	Applicant: PR ID NO. 2013/092 Association: NC		4)	Applicant Address: P O BOX 3518 DURBAN 4000
5)	Existing Licence ID NO. NOT APF	• Holder: NOT APPLICABLE LICABLE	6)	Existing Licence Holder Address: NOT APPLICABLE
7)	Type of applicat	ion: NEW OPERATING LICENCE	8)	Operating Licence Number: LGKZN1301000004
9)	Vehicle Type: B	a	10)	1 X 36+ (SEATED) + 0 (STANDING)
11)	Region: DURBA	N CENTRAL		
12.1	DAVID WEBSTEI EMERGES AT CI TO BORSHOFF S TURN TO JOE SI GEORGE STREE TO JOE SLOVO PROCEEDING TO	R LUTHULI STREET, WHICH EMERGES AT N3.PROCES HIEF ALBERT LUTHULI, AND RETURN RIGHT AT THE F STREET WHICH EMERGES AT CHATTERTON RD ,WHI LOVO STREET, PROCEEDING TO SARATOGA AVENUE T, TURNING RIGHT AT LILLIAN NGOYI STREET. PRO STREET.PROCEED TO HOUGHTON DRIVE WHICH EM D BEN SCHOEMAN FREEWAY. PROCEED TO N1 WHIC UE, TURN RIGHT AT SCHIEDING STREET AND TURN	EDS STRAIGHT ROBOT TO BUR CH PROCEEDS E. TURN AT WO CEED STRAIGH ERGES AT M1 A CH EMERGES A	URN LEFT TO BRAM FISHER STREET, PROCEED STRAIGHT TO TO PIETERMARIIZBURG, TURNING AT ALAN PATON RD, WHICH GER STRAEET, AND PROCEEDS STRAIGHT DOWN TURNING LEFT TO N3, WHICH PROCEED STRAIGHT UNTIL HEIDELBERG RD, AND LMARANS STREET TO PARK STATION, PROCEED TO KING T COMMISSIONER STREET AT ALBERTINA SISULU STREET TURN IND PROCEED TO N1 CONTINUE STRAIGHT TO PRETORIA T KAOSI MAPURA STREET, AND TURN RIGHT TO JEFF MASEMOLA (AY STREET TO PRETORIA STATION. SAME ROUTE WILL APPLY

		transport Department: Transport Province of KwaZulu-Natal		GAZETTE LGKZNG18-2020-DEC REGION: ALL	
1)	Application Nur	nber: APP0126472	2)	Gazette Number: LGKZNG18-2020-DEC	
3)	Applicant: PG C ID NO. 55110956 Association: HC		4)	Applicant Address: P.O BOX 436 PIETERMARITZBURG	
5)	Existing Licence ID NO. NOT APF	e Holder: NOT APPLICABLE LICABLE	6)	3200 Existing Licence Holder Address: NOT APPLICABLE	
7)	Type of applicat	ion: NEW OPERATING LICENCE	8)	Operating Licence Number: NOTAVAILABLE	
9) 11)	Vehicle Type: M Region: UMGUN		10)	1 X 13 (SEATED) + 0 (STANDING)	
12.1	22068T2100D510	0047689 - HOPEWELL TO MATATIELE			
	INBOUND FROM: HOPEWELL TAXI RANK P117 (KPX0001) VIA P117, P338, MR5, DURBAN, CHILLEY, SHEPSTONE, RETURN SHEPSTONE, MR5, (N2) TO MATATIELE. OUTBOUND FROM: MATATIELE VIA (N2), MR5, SHEPSTONE, RETURN SHEPSTONE, CHILLEY, DURBAN, MR5, P388, P117 TO (DESTINATION): HOPEWELL TAXI RANK P117 (KPX0001).				
12.2	22068T2100H300	0047690 - HOPEWELL TO PIETERMARITZBURG.			
	INBOUND FROM: HOPEWELL TAXI RANK P117(KPX0001) VIA P117, P338, MR5, RICHMOND, ALEXANDRA, COLLEGE, WEST, BERG TO BERG STREET RANK NO.4-JAMES TO EAST(KPC0027).				
		DM: BERG STREET RANK NO.4-JAMES TO EAST (KF TO HOPEWELL TAXI RANK P117 (KPX001).	PC0027) VIA BERG	i, EAST, PIETERMARITZ, WEST, COLLEGE, ALEXANDRA, RICHMOND,	
	CONDITIONS: N	O PICKING UP OR SETTING DOWN OF PASSENGEF	RS BETWEEN EAS	T AND FOXHILL ON BOTH FORWARD AND RETURN TRIPS.	

		transport Department: Transport Province of KwaZulu-Natal		GAZETTE LGKZNG18-2020-DEC REGION: ALL
1)	Application Nun	nber: APP0126422	2)	Gazette Number: LGKZNG18-2020-DEC
3)	Applicant: PB N ID NO. 64020263 Association: NC	361081	4)	Applicant Address: P O BOX 479 MTUBATUBA 3935
5)	Existing Licence ID NO. NOT APP	e Holder: NOT APPLICABLE LICABLE	6)	Existing Licence Holder Address: NOT APPLICABLE
7)	Type of applicat	ion: NEW OPERATING LICENCE	8)	Operating Licence Number: NOTAVAILABLE
9)	Vehicle Type: M	ETERED TAXI	10)	1 X 0-8 (SEATED) + 0 (STANDING)
11)	Region: UMKHA	NYAKUDE		
12.1	KZPRERC2776744 - FROM KFC COLEFAX TRADING (PTY) LTD IN MTUBATUBA TO VARIOUS PLACES WITHIN 50KM RADIUS.			

		transport Department: Transport Province of KwaZulu-Natal		GAZETTE LGKZNG18-2020-DEC REGION: ALL
1)	Application Nun	nber: APP0126420	2)	Gazette Number: LGKZNG18-2020-DEC
3)	Applicant: PB N ID NO. 64020263 Association: NC	361081	4)	Applicant Address: P O BOX 479 MTUBATUBA 3935
5)	Existing Licence ID NO. NOT APP	e Holder: NOT APPLICABLE LICABLE	6)	Existing Licence Holder Address: NOT APPLICABLE
7)	Type of applicat	ion: NEW OPERATING LICENCE	8)	Operating Licence Number: NOTAVAILABLE
9)	Vehicle Type: M	ETERED TAXI	10)	1 X 0-8 (SEATED) + 0 (STANDING)
11)	Region: UMKHA	NYAKUDE		
12.1	KZPRERC2776744 - FROM KFC COLEFAX TRADING (PTY) LTD IN MTUBATUBA TO VARIOUS PLACES WITHIN 50KM RADIUS.			

		transport Department: Transport Province of KwaZulu-Natal		GAZETTE LGKZNG18-2020-DEC REGION: ALL
1)	Application Nur	nber: APP0126473	2)	Gazette Number: LGKZNG18-2020-DEC
3)	Applicant: N ML ID NO. 73030704 Association: OS		4)	Applicant Address: P.O BOX 10881 NEWCASTLE KWAZULU-NATAL 2940
5)	Existing Licence ID NO. NOT APP	e Holder: NOT APPLICABLE PLICABLE	6)	Existing Licence Holder Address: NOT APPLICABLE
7)	Type of applicat	tion: NEW OPERATING LICENCE	8)	Operating Licence Number: LGKZN0103000447
9)	Vehicle Type: M		10)	1 X 12 (SEATED) + 0 (STANDING)
11)	Region: AMAJU	BA		
12.1	2100F52100F500	0047716 - OSIZWENI TO NEWCASTLE		
	 (A) OSIZWENI TAXI ASSOCIATION ROUTES TO NEWCASTLE STARTING POINTS 1. FROM SECTION C OSIZWENI (BOB'S SHOPPING COMPLEX). (A) TURN LEFT TO KHUZANI SHOPPING COMPLEX ON THE INTERSECTIONTURN LEFT TO MSOMI, PROCEED AND TURN RIGHT TO MAKHANYA ROAD,PROCEED TILL INTERSECTION AND TURN RIGHT FIVE STAR SHOPPINGCENTRE, TURN LEFT TO XOLANI HIGH SCHOOL ROAD, PROCEED TILLINTERSECTION AND TURN RIGHT TO EMPOMPINI CENTRE THEN TURNLEFT TO (R34) NEWCASTLE ROAD. (B) TURN RIGHT TO LONG HOMES AREA, PROCEED AND TURN LEFT TO TOPRANK,PROCEED UNTIL VALLEY CAFE INTERSECTION AND TURN RIGH POLICE STATION ROAD AND ON THE INTERSECTION TURN LEFT TO (WARD SIX, ZAMAZAMA, PROCEED TILL MAKHASANA INTERSECTION AND TURN RIGH RIGHT,PROCEED AND TURN LEFT TO EMPOMPINI, TURN LEFT TO (R34)NEWCASTLE ROAD. (C) PROCEED TO OSIZWENI HIGH SCHOOL TURN LEFT AND TURN RIGHT TOTOP RANK, PROCEED TILL VALLEY CAFE INTERSECTION, PROCEED EGAGASINI GENERAL DEALER, PHUMLA MQASHI GENERAL DEALER,MAKHASANA GENERAL DEALER PROCEED AND TURN LEFT TO EMPOMPINIA AND TURN LEFT TO (R34)NEWCASTLE ROAD. 			
	TO NEWCASTLE			
	TÓ LADYSMITH RETURN. (B) PROCEED FI	ROAD, ALLEN STREET AND TURN LEFT TOKIRKLAN ROM MATHUKUSA INTERSECTION WITH (R34) NEW(ID STREET TURN CASTLEROAD TIL	L N11 (NATIONAL ROAD)TURN TO LEFT TO N11 THEN TURNRIGHT RIGHT TO VOORTREKKER AND TO TONEWCASTLE TERMINUS AND L INTERSECTION TURN RIGHT TO N11 (NATIONAL ROAD) TO THE THIRD INTERSECTION AND TURN RIGHT TOLADYSMITH
	TERMÍNUS AND	REET AND TURN LEFT TO EITHERMURCHISON OR RETURN ALONG THE RESERVE ROUTE TOOSIZWE O PICKING UP OR DROPPING OFF ON THE N34 AND	NI.	ET TURN RIGHT TO VOORTREKKER ROADTO NEWCASTLE
12.2	2100F52100F500	0047717 - NEWCASTLE SUBURBS (EMAKHISINI) TO N	NEWCASTLE	
	POINT NEWCAS DRAKENSBERG TO VON ECK ST INTERSECTION	TLE TERMINUS FROM TERMINUS TURN LEFT TO VO ROAD INTERSECTION AND TURN RIGHT TO DRAKE REET, TURN LEFT TO AQUA-MARINE STREET AND	DORTREKKER RC ENSBERG ROAD, TURN RIGHT TO A CK STREET INTEI	DED AND OFF-LOADED ANYWHERE AT THEIR REQUEST.STARTING DAD AND TURN LEFT TO ALLEN STREET, PROCEED UNTIL PROCEED AND TURN LEFT TO TUGELA DRIVE AND TURN RIGHT AMETHYS STREET TURN RIGHT TO DRAKENSBERG ROAD, ON THE RSECTION AND TURN RIGHT TO MURCHISON ON THE SECOND LE TERMINUS.
12.3	2100F52100F600	0047718 - OSIZWENI TO KWAMDAKANE		
	MOVE BETWEER CROSS MBABAN	N MAFAHLAWANE AND (42) OR INVERNESS AREA. F NE RIVER NEAR SPOOKMILL FARM AND PROCEED 1	PROCEED TILL SK	U CROSS THE BRIDGE OF NTENDEKA RIVER. CONTINUE AND RAAM AREA NEAR RAMLAN STORE AND PROCEED TILL YOU AAGTE, PROCEED TILL BLACKBANK PRIMARY SCHOOL, INIEVALE AREA TILL MDAKANE TERMINUS AND BACK TO
12.4	2100F52100F500	0047719 - OSIZWENI TO NEWCASTLE		
	RÓAD TILL ALBE TURN LEFT TO S WESSEL DRIVE NEAR CEMETEF MURCHISON ST VOORTREKKER (B) (I)PROCEED TO LADYSMITH AND RETURN. (II)PROCEED FR PROCEED TILL ROAD, ALLEN S TERMINUS AND	ERT WESSEL DRIVE ON THE THIRD INTERSECTION STEPHENSON STREET, PROCEED TILL INTERSECTI INTERSECTION,THEN TURN RIGHT TO FARADAY S' 3Y AND TURN LEFT TO VAN DER BIJLROAD AND TUI REET ON SECOND INTERSECTION TURN RIGHT TO ROAD AND PROCEED TILL NEWCASTLE TERMINUS FROM MATHUKUSA INTERSECTION WITH (R34) NEY ROAD, ALLEN STREET AND TURN LEFT TOKIRKLAN COM MATHUKUSA INTERSECTION WITH (R34) NEWC THE LEFT OFF-RAMP TO ALBERT WESSEL DRIVE AN THEET AND TURN LEFT TO EITHER MURCHISON OF RETURN.	TURN RIGHT TO I ON AND TURN LE TREET AND TURN RN RIGHT TO HAF ALLEN STREET / S AND RETURN TO WCASTLEROAD T ID STREET TURN ASTLE ROAD TILI ND PROCEED TO	HT TO NEWCASTLE INDUSTRIAL, PROCEED WITH ASIPHEPHE DIESEL STREET AND TURN RIGHT TO GUTENBERG ROAD AND FT TO MARCONI DRIVE, PROCEED AND TURN RIGHT TO ALBERT I RIGHT TO INDUSTRIA STREET, PROCEED TILL INTERSECTION ROWICK STREET TURN LEFT TO EITHER HARDING STREET OR AND TURN LEFT TO KIRKLAND STREET AND TURN RIGHT TO O OSIZWENI. TILL N11 (NATIONAL ROAD) TURN LEFT TO N11 THEN TURNRIGHT RIGHT TO VOORTREKKER ROAD AND TO NEWCASTLE TERMINUS L INTERSECTION TURN RIGHT TO N11 (NATIONAL ROAD) AND THE THIRD INTERSECTION AND TURN RIGHT TO LADYSMITH EET, TURN RIGHT TO VOORTREKKER ROAD TO NEWCASTLE
12.5	FROM SIZWE TA ALONG LADYSM ALONG KERK S	IITH ROAD,LEFT INTO R23 RIGHT INTO UTRECHT R(TREET TO THE STATION TAXI RANK IN VRYHEID AN R AGREEMENT RESTRICTION : BETWEEN NEWCAS	DAD RIGHT INTO D RETURN OVER	IURCHISON STREET RIGHT INTO ALLEN STREET CONTINUE R34 LEFT AT BLOOD RIVER TO R34 INTO VRYHEID CONTINUE THE SAME ROUTE.TIME TABLE : AS AND WHEN REQUIRED D NO PERSONS WILL BEPICKED UP AND ALSO BETWEEN VRYHEID



		transport Department: Transport Province of KwaZulu-Natal		GAZETTE LGKZNG18-2020-DEC REGION: ALL
	SAANA SAANA			
1) 3)	Applicant: SK N ID NO. 7401275		2) 4)	Gazette Number: LGKZNG18-2020-DEC Applicant Address: 146 GREENBURY DRIVE GREENBURY PHOENIX 4068
5)	Existing Licence ID NO. NOT APF	e Holder: NOT APPLICABLE PLICABLE	6)	Existing Licence Holder Address: NOT APPLICABLE
7)	Type of applicat	tion: NEW OPERATING LICENCE	8)	Operating Licence Number: 1262796
9)	Vehicle Type: M		0) 10)	1 X 9-16 (SEATED) + 0 (STANDING)
11)	Region: GREAT		10)	
12.1	FROM PHOENIX PHOENIX HIGHV PASSENGERS, L UP PASSENGER	VAY, PICK UP PASSENGERS, RIGHT TO LONG BURY, F LEFT TO FERNHAM DRIE, PICK UP PASSENGERS INTC	PICK UP PASSE INDUSTRIAL F IS RIGHT TO PI	EFT TO LONGCROFT ROAD, PICK UP PASSENGERS, RIGHT TO ENGERS, CROSS PHOENIX HIGHWAY TO LENHAM DRIVE PICK UP PARK DRIVE PICK UP PASSENGERS LEFT TO HUNSLET DRIVE PICK HOENIX HIGHWAY, PICK UP PASSENGERS TO HILLHEAD DRIVE
12.2	KZPRERC2759447 - INNER CIRCLE UNIT 1, 2, 3, 4, 7 AND 8 FROM PHOEMIX TAXI RANK NO.86, LEFT TO LONGCROFT PICK UP PASSENGERS, RIGHT TO PHOENIX HIGHWAY PICK UP PASSENGERS, RIGHT TO RIDGECRORT DRIVE PICK UP PASSENGERS, RIGHT TO LONGBURRY DRIVE PICK UP PASSENGERS, LEFT TO CROFTBURY DRIVE PICK UP PASSENGERS, LEFT TO EASTBURY DRIVE PICK UP PASSENGERS, RIGHT TO WHITE HOUSE SHOPPING CENTRE. FROM WHITE HOUSE SHOPPING CENTRE INTO R103 LEFT INTO PHOENIX HIGHWAY, LEFT TO GREENBURY DRIVE, LEFT TO DALEVIEW DRIVE, LEFT TO STONEBRIDGE DRIVE, LEFT TO RISEGATE DRIVE, LEFT TO STONEBRIDGE DRIVE AGAIN, RIGHT TO GREENBURY DRIVE, LEFT TO TOWER ROAD, LEFT TO CARDINAL ROAD, RIGHT TO STONEBRIDGE DRIVE, LEFT TO ACARA STREET, LEFT TO STONEBRIDGE DRIVE, LEFT TO PHOENIX HIGHWAY, RIGHT TO PHOENIX PLAZA TAXI RANK NO.86.			
12.3	KZPRERC2759496 - INNER CIRCLE UNIT 1, 2, 3, 4, 5, 6, 7, 8, 9, 10, 11, 12 AND 13 FROM PHOENIX TAXI RANK NO. 86 TO PANDORA ROAD, RIGHT TO LONGCROFT PICK UP PASSENGERS, RIGHT TO LONGBURY DRIVE PICK UP PASSENGERS, INTO LENHAM DRIVE PICK UP PASSENGERS, LEFT TO WHETSTONE DRIVE, PICK UP PASSENGERS, LEFT TO BROOKSTONE DRIVE PIC UP PASSENGERS AND RETURN AT THE CLINIC, PICK UP PASSENGERS, LEFT TO FERNHAM DRIVE PICK UP PASSENGERS, LEFT TO PHOENIX INDUTRIAL PARK PICK UP PASSENGERS RIGHT TO PHOENIX HIGHWAY PICK UP PASSENGERS LEFT TO CLAYFIELD DRIVE PICK UP PASSENGERS, LEFT TO CRANBROOK DRIVE PICK UP PASSENGERS, RIGHT TO ROCKFORD DRIVE, LEFT TO REDBURY DRIVE, LEFT TO RUSTON PLACE PICK UP PASSENGERS, LEFT TO PHOENIX HIGHWAY PICK UP PASSENGERS, RIGHT TO RI3 INTO WHITE HOUSE AND RETURN ON THE SAME ROUTE.			
12.4				
12.5	KZPRERC2759594 - PALM VIEW ROUTE INNER CIRCLE UNIT 20, 21, 23 AND 25 FROM PHOENIX PLAZA TAXI RANK NO.86 LEFT TO PERGUSUS ROAD PICK UP PASSENGERS, RIGHT TO PHOENIX HIGHWAY PICK UP PASSENGERS, LEFT TO HANNAFORD DRIVE PICK UP PASSENGERS, RIGHT TO CANEHAVEN DRIVE PICK UP PASSENGERS, RIGHT TO JG CHAMPION DRIVE PICK UP PASSENGERS, LEFT TO PALMVIEW DRIVE PICK UP PASSENGERS, RIGHT TO TRENANCE PARK DRIVE PICK UP PASSENGERS, LEFT TO CENTRAL PARK DRIVE PICK UP PASSENGERS LEFT TO PALMVIEW DRIVE PICK UP PASSENGERS RIGHT TO JG CHAMPION DRIVE PICK UP PASSENGERS, LEFT TO CANEHAVEN DRIVE PICK UP PASSENGERS, LEFT TO HANNAFORD DRIVE PICK UP PASSENGERS RIGHT TO THO HOENIX HIGHWAY PICK UP PASSENGERS, LEFT TO DANDAR DOAD DO PHOENIX TAXI RANK NO.86 IN PHOENIX PLAZA.			
12.6	KZPRERC2759643 - TERRANCE MANOR ROUTE UNTI 15, 19, 20, 23 AND 24 FROM PHOENIX PLAZA RANK NO.86 PICK UP PASSENGERS, RIGHT TO PANDORA ROAD PICK UP PASSENGERS RIGHT TO PHARTHENON STREET PICI UP PASSENGERS RIGHT TO CHARTFORD DRIVE PICK UP PASSENGERS, RIGHT TO CHARTFORD DRIVE PICK UP PASSENGERS, LEFT TO SUNFORD DRIVE PICK UP PASSENGERS, RIGHT TO ALLENFORD DRIVE PICK UP PASSENGERS, LEFT TO DIPSIDE ROAD PICK UP PASSENGERS, LEFT TO HANNAFORD DRIVE PICK UP PASSENGERS, LEFT TO CANEHAVEN DRIVE PICK UP PASSENGERS, INTO BROOKDALE DRIVE PICK UP PASSENGERS, LEFT TO CARDHAM DRIVE AND RETURN ON CARDHAM DRIVE TO JOIN CRESTBROOK DRIVE, LEFT TO PALMVIEW DRIVE PICK UP PASSENGERS, TO TENANCE PARK DRIVE PICK UP PASSENGERS, RIGHT TO CENTRAL PARK DRIVE PICKUP PASSENGERS, RIGHT TOPALMVIEW DRIVE PICK UP PASSENGERS, RIGHT TO CRESTBROOK DRIVE PICK UP PASSENGERS, LEFT TO BROOKDALE DRIVE PICK UP PASSENGERS TO CANEHAVEN DRIVE PICK UP PASSENGERS, RIGHT TO CANEHAVEN DRIVE TO TO BROOKDALE DRIVE PICK UP PASSENGERS, LEFT TO TENANCE PARK DRIVE PICK UP PASSENGERS, RIGHT TO CENTRAL PARK DRIVE PICKUP PASSENGERS, RIGHT TOPALMVIEW DRIVE PICK UP PASSENGERS, RIGHT TO CRESTBROOK DRIVE PICK UP PASSENGERS, LEFT TO BROOKDALE DRIVE PICK UP PASSENGERS TO CANEHAVEN DRIVE PICK UP PASSENGERS, RIGHT TO HANNAFORD DRIVE PICK UP PASSENGERS, RIGHT TOP PHOENIX HIGHWAY, PICK UP PASSENGERS, LEFT TO LONGCROFT, RIGHT TO PANDORA STREET TO PHOENIX TAXI RANK NO.86 IN PHOENIX PLAZA.			
12.7	FROM PHOENIX HIGHWAY PICK RUDMORE DRIV PASSENGERS, I PICK UP PASSE HANNAFORD DF	UP PASSENGERS, LEFT TO STANMORE DRIVE PICK U E PICK UP PASSENGERS, LEFT TO FORESTHAVEN DF LEFT TO JG CHAMPION PICK UP PASSENGERS, LEFT NGERS, LEFT TO CANEHAVEN DRIVE PICK UP PASSEI	IP PASSENGEF RIVE PICK UP F TO CANEHAVE NGERS, LEFT 1	TO PARTHENON PICK UP PASSENGERS, RIGHT TO PHOENIX IS, LEFT TO GROVE END DRIVE PICK UP PASSENGERS, LEFT TO ASSENGERS, RIGHT TO VIEWHAVEN DRIVE PICK UP N DRIVE PICK UP PASSENGERS, LEFT TO FOREST HAVEN DRIVE FO FOREST HAVEN DRIVE PICK UP PASSENGERS, RIGHT TO PASSENGERS, LEFT TO LONGCROFT, RIGHT TO PANDORA ROAD

		transport Department: Transport Province of KwaZulu-Nata	al	GAZETTE LGKZNG18-2020-DEC REGION: ALL
12.8	FROM PHOENIX WHITEHOUSE P LEFT TO M27 (J/ PHOENIX TO VE FROM PHOENIX PASSENGERS P UP PASSENGERS STREET TAXI R/ RETURN ROUTE	ICK UP POINT, PICK UP PASSENGERS ABU NGCOBO DRIVEJ INTO IRELAND S RULAM (ALTERNATIVE ROUTE) TAXI RANK NO.86 PICK UP PASSENG IGHT TO INDUSTRIAL PARK PICK UP I IS, LEFT TO JG CHAMPION DRIVE PICI ANK IN VERULAM.	STREET VERULAM AND RETURN ON THE SAME IERS LEFT TO PEGASUS STREET PICK UP PAS: PASSENGERS, RIGHT TO FERNHAM DRIVE PIC K UP PASSENGERS, LEFT TO R102 (GOPALAL I	NT PICK UP PASSENGERS CÓNTINUE ON R103, E ROUTE. SENGERS LEFT TO PHOENIX HIGHWAY PCIK UP IX UP PASSENGERS, LEFT TO LENHAM DRIVE PICK
12.9	FROM PHOENIX PARTHENON PIO	90 - PHOENIX TO MT EDGECOMBE TAXI RANK NO.86 IN PHOENIX PLAZA CK UP PASSENGERS RIGHT TO PHOE		IREET PICK UP PASSENGERS LEFT TO O R102, LEFT TO SIPHOSETHU ROAD, LEFT TO RANK NO.86 IN PHOENIX PLAZA ON THE SAME
12.10	FROM PHOENIX PARTHENON PIC FLANDERS DRIV STREET, LEFT T RANK 39 IN DUR FROM BRAMFIS RANK 57 IN DUR FROM JULIUS N RANK 250 IN DU	CK UP PASSENGERS, RIGHT TOPHOE (E, INTO M41, RIGHT INTO BRAMFISHI O A B XUMA STREET INTO RANK NO.: BAN HER ROAD LEFT TO GREY STREET LE IBAN YERERE AVENUE RIGHT TO MARKET RBAN HER ROAD INTO DAVID WEBSTER STI HER ROAD INTO DAVID WEBSTER STI	ER ROAD, LEFT TO SOLDIERS WAY LEFT TO DI 79 IN DURBAN. EFT TO PRINCE EDWARD STREET TO RANK NC ROAD RIGHT TO JOHANNES NKOSI STREET TO	TO R102, LEFT TO SIPHOSETHÚ ROAD, LEFT TO ENNIS HURLEY STREET, LEFT TO INGCUCE

		transport Department: Transport Province of KwaZulu-Natal		GAZETTE LGKZNG18-2020-DEC REGION: ALL
1)	Application Nur	nber: APP0126479	2)	Gazette Number: LGKZNG18-2020-DEC
3)	Applicant: LG N ID NO. 51082455	IOLEFE	4)	Applicant Address: PO BOX 95 IMPENDLE 3227
5)	Existing Licence ID NO. NOT APP	e Holder: NOT APPLICABLE PLICABLE	6)	Existing Licence Holder Address: NOT APPLICABLE
7) 9)	Type of applicat Vehicle Type: M	tion: NEW OPERATING LICENCE	8) 10)	Operating Licence Number: LGKZN0403000363 1 X 15 (SEATED) + 0 (STANDING)
11)	Region: UMGUN	IGUNDLOVU		
12.1	22068T22068T00	051028 - IMPENDLE TO BULWER (VIA NEW FO	OUR CENT).	
	(R617) BULWER LEADING TO KW	ROAD AT NEW FOUR CENT, PASS NCWADI T	URN OFF, KWA-MBOKO SSENGERS, RETURN A	INTO (P130), THEN OPERATE AS PER ROUTE (1), TURN RIGHT INTO DDO, KWA-HLANGANANI, TURN LEFT INTO UNNAMED ROAD, LONG THE SAME ROUTE, TURN LEFT TO REJOIN (R617) BULWER
			R ROAD AND THEN OF	PERATE AS PER FORWARD ROUTE, BACK TO IMPENDLE DISTRICTS
	RETURN ROUTE		CONVEYED TO IMPEN	OFF AND BULWER TAXI RANK, ON FORWARD ROUTE, BUT ON THE IDLE TAXI RANK AND IMPENDLE DISTRICTS. BUT PASSENGERS TO THE MUNICIPALITY.
12.2	22068T22068T00	0051052 - CHARTER SERVICE		
12.3		E TAXI RANK TO POINT WITHIN PROVINCE OF 1051027 - IMPENDLE AND DISTRICT TO BULWE		NG UP OR SETTING DOWN OF PASSENGERS EN ROUTES.
	FROM IMPENDL AS PER ROUTE BRIDGE, TURN I ROAD TILL TURI UMKHOMAZANE TURN LEFT INTO PASSENGERS C	E TAXI RANK, TURN RIGHT INTO MAFAHLENI (29), CROSS INZINGA BRIDGE, TURN LEFT AN LEFT INTO (P128), LEADING TO INGWE MUNIC N LEFT INTO (P127), PROCEED TO PICK UP AT RIVER, PASS D1356, THEN TURN RIGHT TO F D (R617) BULWER ROAD AND PROCEED, TURI NNLY, RETURN ALONG THE SAME ROAD, TUR	STREET, TURN RIGHT ID PROCEED ALONG (F IPALITY (BULWER), PIO F HALFDEAL, UPPER – REJOIN (P128), PROCE N RIGHT INTO UNNAMI	INTO (P130), TURN RIGHT INTO (P127), PROCEED, THEN OPERATE P127), TILL PASS UMKHOMAZI LOCATION, CROSS UMKHOMAZI CK UP AT LOWER MAKHUZENI, THEN RETURN ALONG THE SAME MAKHUZENI, BROTHENI, TURN LEFT INTO (P247) CROSS ED TO PICK UP AT SOLOKOHLO LOCATION, ALONG THE ROUTE, ED ROAD LEADING TO KWAHLANGANANI CLINIC, DROP OFF JUWER ROAD, PROCEED, TURN LEFT INTO BULWER TAXI RANK.
	RANK. (RESTRIC	TAXI RANK, TURN RIGHT INTO (R617) BULWE CTED FROM PICKING UP BETWEEN (P128) AN	D (R617) BULWER ROA	PER FORWARD BACK TO IMPENDLE DISTRICT AND IMPENDLE TAXI D).
12.4		0051024 - 1. INGUGA TO PIETERMARITZBURG		
	PRIMARY SCHO PASS EQUTSHII EQUTSHINI BRII	O, INGUGA LOCATION, OPERATE ALONG (A18 OL, OKHALWENI THEN PROCEED TO EBHALE ILOCATION CROSS KWA-NGIVI RIVER AND 1	EKIŚI FROM OKHALWEN THEN PASS KWA-K.ZUL T (D1226) AND (D1227)	STORE FROM THERE PROCEED INTO (D1227) PASS INGUGA NI TURN RIGHT INTO (A1881) CROSS EQUTSHINI RIVER AND THEN U THEN TURN LEFT INTO (D1226) THEN PROCEED TILL CROSS AT EBHALEKISI AND THEN PROCEED PASS KWAMHLAKUVANA D PICK UP AND SETTING DOWN.
	RETURN.			
	LEADING TO SH PROCEED UNTI LOCATIONS: EP BRIDGE, ENTOK	ALLFISH TO PICK UP AND SETTING DOWN ÁN L TURN LEFT INTO (P127) AT THE INTERSECT AYIPINI AND (D1234),EMBALIYEZWE STORE, F	ND THEN RETURN ALO ION OF (D1226) AND (F KWA-BHENCE,KWAQW	IN LEFT TO REJOIN (D1226) AND THEN PROCEED INTO (A1880) NG THE SAME ROAD TILL TURN LEFT TO REJOIN (D1226) THEN 127)THEN PROCEED TILL PASS THE FOLLOWING DISTRICTS OR EBEDE, BRINGTON, STHUNJWANA, MQABULAGUDU, KWA-KHETHA FT INTO MAFAHLENI STREET AND THEN LEFT INTO IMPENDLE TAXI
	ALTERNATIVE.			
	AND (P127), THE ROAD, TURN LE GEBHASI STORI FOLLOWING LO EDENDALE ROA HAVELOCK TAX TAXI RANK TO L DROP OFF PAS	EN PROCEED STRAIGHT INTO (P127), PASS KN FT INTO (R617) BULWER ROAD, THEN PROCE E, BOSTON FARMERS EXCHANGE AND BOSTI CATIONS: KWASANTI CLINIC, ELANDSKOP, TA D, DAMBUZA, EDENDALE HOSPITAL, PLESSIS I RANK TO DROP OFF AND THEN PROCEED IN PROP OFF AND THEN TURN RIGHT INTO HAVE SENGERS ALONG THE ROUTE, TURN RIGHT I	WA-GOMANE, (D14), PF IED PASS THE FOLLOV ON POLICE STATION, T YYLORS HALL, KWA-GE SLAER AND PLESSISLA VTO PINE STREET, TURN NTO CHAPEL STREET, TURN NTO CHAPEL STREET,	RIGHT INTO (P130), PROCEED TILL THE INTERSECTION OF (P130) ROCEED TILL THE INTERSECTION OF (P127) AND (R617) BULWER VING LOCATIONS: BOSTON CALTEX SERVICE STATION, KWA- URN RIGHT INTO (P7), ELANDSKOP, ELANDSKOP ROAD, PASS THE ZUBUSO, KWA-VULISAKA, HENLY DAM, PROCEEED INTO (M70), ER INDUSTRIAL, MASONS MILL, CAMPS DRIFT, TURN INTO RN LEFT INTO HAVELOCK STREET, TURN LEFT INTO HAVELOCK RIGHT INTO PINE STREET, TURN LEFT INTO CHURCH STREET, TO LEFT INTO (M70) LONGMARKET STREET, PROCEED TILL TURN TO HAVELOCK STREET, TURN LEFT INTO HAVELOCK TAXI RANK TO
	RETURN ROUTE	E		
				N LEFT INTO BAVERSTOCK STREET, TURN LEFT ITO RAILWAY VARD ROUTE ALL THE WAY BACK TO IMPENDLE TAXI RANK.

		transport Department: Transport Province of KwaZulu-Natal		GAZETTE LGKZNG18-2020-DEC REGION: ALL
1)	Application Nun	nber: APP0126480	2)	Gazette Number: LGKZNG18-2020-DEC
3)	Applicant: SK N ID NO. 74012751 Association: PH		4)	Applicant Address: 146 GREENBURY DRIVE GREENBURY PHOENIX 4068
5)	Existing Licence ID NO. NOT APF	e Holder: NOT APPLICABLE LICABLE	6)	Existing Licence Holder Address: NOT APPLICABLE
7)	Type of applicat	ion: NEW OPERATING LICENCE	8)	Operating Licence Number: 1269495
9)	Vehicle Type: M		10)	1 X 9-16 (SEATED) + 0 (STANDING)
11)	Region: GREAT	ER NORTH	,	
12.1	FROM PHOENIX PHOENIX HIGHV PASSENGERS, L UP PASSENGER	VAY, PICK UP PASSENGERS, RIGHT TO LONG BURY, PICK U EFT TO FERNHAM DRIE, PICK UP PASSENGERS INTO INDUS	P PASSE STRIAL F	EFT TO LONGCROFT ROAD, PICK UP PASSENGERS, RIGHT TO INGERS, CROSS PHOENIX HIGHWAY TO LENHAM DRIVE PICK UP PARK DRIVE PICK UP PASSENGERS LEFT TO HUNSLET DRIVE PICK HOENIX HIGHWAY, PICK UP PASSENGERS TO HILLHEAD DRIVE
12.2	2.2 KZPRERC2759447 - INNER CIRCLE UNIT 1, 2, 3, 4, 7 AND 8 FROM PHOEMIX TAXI RANK NO.86, LEFT TO LONGCROFT PICK UP PASSENGERS, RIGHT TO PHOENIX HIGHWAY PICK UP PASSENGERS, RIGHT TO RIDGECRORT DRIVE PICK UP PASSENGERS, RIGHT TO LONGBURRY DRIVE PICK UP PASSENGERS, LEFT TO CROFTBURY DRIVE PICK UP PASSENGERS, LEFT TO EASTBURY DRIVE PICK UP PASSENGERS, RIGHT TO WHITE HOUSE SHOPPING CENTRE. FROM WHITE HOUSE SHOPPING CENTRE INTO R103 LEFT INTO PHOENIX HIGHWAY, LEFT TO GREENBURY DRIVE, LEFT TO DALEVIEW DRIVE, LEFT TO STONEBRIDGE DRIVE, LEFT RISEGATE DRIVE, LEFT TO STONEBRIDGE DRIVE AGAIN, RIGHT TO GREENBURY DRIVE, LEFT TO TOWER ROAD, LEFT TO CARDINAL ROAD, RIGHT STONEBRIDGE DRIVE, LEFT TO ACARA STREET, LEFT TO STONEBRIDGE DRIVE, LEFT TO PHOENIX HIGHWAY, RIGHT TO PANDORA INTO PHOENIX PLAZA TAXI RANK NO.86.			
12.3	KZPRERC2759496 - INNER CIRCLE UNIT 1, 2, 3, 4, 5, 6, 7, 8, 9, 10, 11, 12 AND 13 FROM PHOENIX TAXI RANK NO. 86 TO PANDORA ROAD, RIGHT TO LONGCROFT PICK UP PASSENGERS, RIGHT TO LONGBURY DRIVE PICK UP PASSENGERS, INTO LENHAM DRIVE PICK UP PASSENGERS, LEFT TO WHETSTONE DRIVE, PICK UP PASSENGERS, LEFT TO BROOKSTONE DRIVE PI UP PASSENGERS AND RETURN AT THE CLINIC, PICK UP PASSENGERS, LEFT TO FERNHAM DRIVE PICK UP PASSENGERS, LEFT TO PHOENIX INDUTRIAL PARK PICK UP PASSENGERS RIGHT TO PHOENIX HIGHWAY PICK UP PASSENGERS LEFT TO CLAYFIELD DRIVE PICK UP PASSENGERS, LEFT TO CRANBROOK DRIVE PICK UP PASSENGERS, RIGHT TO ROCKFORD DRIVE, LEFT TO REDBURY DRIVE, LEFT TO RUSTON PLACE PICK UP PASSENGERS, LEFT TO PHOENIX HIGHWAY PICK UP PASSENGERS, RIGHT TO RIO3 INTO WHITE HOUSE AND RETURN ON THE SAME ROUTE.			
12.4	KZPRERC2759545 - INNER CIRCLE UNTI 13, 14, 15 AND 16 FROM PHOENIX PLAZA TAXI RANK NO.86, RIGHT TO PANDORA STREET PICK UP PASSENGERS, RIGHT TO PHATHEON STREET PICK UP PASSENGER RIGHT TO J G CHAMPION DRIVE PICK UP PASSENGERS, RIGHT TO BRAISFORD AVENUE PICK UP PASSENGERS INTO TATFORD AVENUE PICK UP PASSENGERS, LEFT TO NORTHCROFT AVENUE PICK UP PASSENGERS, LEFT TO SUNFORD AVENUE PIC UP PASSENGERS, RIGHT TO LENHAM DRIVE I UP PASSENGERS, LEFT TO NORTHCROFT AVENUE PICK UP PASSENGERS LEFT TO AVELEN CRESCENT PICK UP PASSENGERS, RIGHT TO LENHAM DRIVE I UP PASSENGERS, LEFT TO NORTHCROFT AVENUE PICK UP PASSENGERS LEFT TO AVELEN CRESCENT PICK UP PASSENGERS, RIGHT TO NEDLEN ROAD PICK UP PASSENGERS, RIGHT TO ESLEEN CRESCENT PICK UP PASSENGERS LEFT TO NORTHCROFT DRIVE PICK UP PASSENGERS, LEFT ESLEEN CRESCENT PICK UP PASSENGERS RIGHT TO RUFFLEEN ROAD PICK UP PASSENGERS, LEFT TO IVERHAM ROAD, PICK UP PASSENGERS RIGHT TO CHIPPENHAM ROAD PICK UP PASSENGERS RIGHT TO LENHAM DRIVE PICK UP PASSENGERS, LEFT TO WESTHAM DRIVE, PICK UP PASSENGERS RIGHT TO HEXHAM ROAD, PICK UP PASSENGERS, LEFT TO IVERHAM ROAD, PICK UP PASSENGERS RIGHT TO CHIPPENHAM ROAD PICK UP PASSENGERS RIGHT TO HEXHAM ROAD, PICK UP PASSENGERS AND TURN BACK AT KWAMAMBA STORES ON WESTHAM ROAD, PICK UP PASSENGERS LEFT TO HEXHAM ROAD, PICK UP PASSENGERS RIGHT TO TOTTENHAM PLACE, PICK UP PASSENGERS LEFT TO HEXHAM, LEFT TO WICKENHAM PLACE PICK UP PASSENGERS LEFT TO HEXAM, LEFT TO WESTHAM ROAD PICK UP PASSENGERS LEFT TO HEXHAM ROAD, PICK UP PASSENGERS RIGHT TO JG CHAMPION DRIVE PICK PASSENGERS RIGHT TO TOTTENHAM PLACE, PICK UP PASSENGERS LEFT TO HEXHAM NO.86.			INUE PICK UP PASSENGERS INTO TATFORD AVENUE PICK UP DRD AVENUE PIC UP PASSENGERS, RIGHT TO LENHAM DRIVE PICK AVELEN CRESCENT PICK UP PASSENGERS RIGHT TO NEDLEN S LEFT TO NORTHCROFT DRIVE PICK UP PASSENGERS, LEFT TO SSENGERS RIGHT TO LENHAM DRIVE PICK UP PASSENGERS, UP PASSENGERS, LEFT TO IVERHAM ROAD, PICK UP STHAM ROAD PICK UP PASSENGERS AND TURN BACK AT M ROAD, PICK UP PASSENGERS LEFT TO BROOKSFERN ROAD, TO HEXHAM, LEFT TO TWICKENHAM PLACE PICK UP PASSENGERS M PICK UP PASSENGERS RIGHT TO JG CHAMPION DRIVE PICK UP
12.5	KZPRERC2759594 - PALM VIEW ROUTE INNER CIRCLE UNIT 20, 21, 23 AND 25 FROM PHOENIX PLAZA TAXI RANK NO.86 LEFT TO PERGUSUS ROAD PICK UP PASSENGERS, RIGHT TO PHOENIX HIGHWAY PICK UP PASSENGERS, LEFT TO HANNAFORD DRIVE PICK UP PASSENGERS, RIGHT TO CANEHAVEN DRIVE PICK UP PASSENGERS, RIGHT TO JG CHAMPION DRIVE PICK UP PASSENGERS, LEFT TO PALMVIEW DRIVE PICK UP PASSENGERS, RIGHT TO TRENANCE PARK DRIVE PICK UP PASSENGERS, LEFT TO CENTRAL PARH DRIVE PICK UP PASSENGERS LEFT TO PALMVIEW DRIVE PICK UP PASSENGERS RIGHT TO JG CHAMPION DRIVE PICK UP PASSENGERS, LEFT TO CANEHAVEN DRIVE PICK UP PASSENGERS, LEFT TO HANNAFORD DRIVE PICK UP PASSENGERS RIGHT TO TO PHOENIX HIGHWAY PICK UP PASSENGERS, LEFT TO LONGCROFT, RIGHT TO PANDORA ROAD TO PHOENIX TAXI RANK NO.86 IN PHOENIX PLAZA.			
12.6	FROM PHOENIX UP PASSENGER DRIVE PICK UP I HANNAFORD DF LEFT TO CARDH TO TENANCE PA PASSENGERS, F PICK UP PASSEI	S RIGHT TO CHARTFORD DRIVE PCICK UP PASSENGERS, F PASSENGERS, RIGHT TO ALLENFORD DRIVE PICK UP PASS RIVE PICK UP PASSENGERS, LEFT TO CANEHAVEN DRIVE PI IAM DRIVE AND RETURN ON CARDHAM DRIVE TO JOIN CRE- NRK DRIVE PICK UP PASSENGERS, RIGHT TO CENTRAL PAR	IIGHT TC ENGERS CK UP F STBROC K DRIVE T TO BR RS, RIGH	PASSENGERS, INTO BROOKDALE DRIVE PICKUP PASSENGERS, IX DRIVE, LEFT TO PALMVIEW DRIVE PICK UP PASSENGERS LEFT PICKUP PASSENGERS, RIGHT TOPALMVIEW DRIVE PICKUP OOKDALE DRIVE PICK UP PASSENGERS TO CANEHAVEN DRIVE IT TO PHOENIX HIGHWAY, PICK UP PASSENGERS, LEFT TO
12.7	FROM PHOENIX HIGHWAY PICK RUDMORE DRIV PASSENGERS, L PICK UP PASSEL HANNAFORD DF	UP PASSENGERS, LEFT TO STANMORE DRIVE PICK UP PAS E PICK UP PASSENGERS, LEFT TO FORESTHAVEN DRIVE P LEFT TO JG CHAMPION PICK UP PASSENGERS, LEFT TO CAN NGERS, LEFT TO CANEHAVEN DRIVE PICK UP PASSENGERS	SENGEF ICK UP F NEHAVE 3, LEFT 1	TO PARTHENON PICK UP PASSENGERS, RIGHT TO PHOENIX 35, LEFT TO GROVE END DRIVE PICK UP PASSENGERS, LEFT TO PASSENGERS, RIGHT TO VIEWHAVEN DRIVE PICK UP N DRIVE PICK UP PASSENGERS, LEFT TO FOREST HAVEN DRIVE TO FOREST HAVEN DRIVE PICK UP PASSENGERS, RIGHT TO PASSENGERS, LEFT TO LONGCROFT, RIGHT TO PANDORA ROAD

		transport Department: Transport Province of KwaZulu-Nata	al	GAZETTE LGKZNG18-2020-DEC REGION: ALL
12.8	FROM PHOENIX WHITEHOUSE PI LEFT TO M27 (JA PHOENIX TO VE FROM PHOENIX PASSENGERS R UP PASSENGER STREET TAXI RA RETURN ROUTE	CK UP POINT, PICK UP PASSENGER: BU NGCOBO DRIVE) INTO IRELAND RULAM (ALTERNATIVE ROUTE) TAXI RANK NO.86 PICK UP PASSENG IGHT TO INDUSTRIAL PARK PICK UP S, LEFT TO JG CHAMPION DRIVE PIC INK IN VERULAM. STREET TAXI RANK IN VERULAM, INT	K HIGHWAY PCIK UP PASSENGER, TO RANK NO.102 S CONTINUE TO MT EDGECOMBE PICK UP POINT P STREET VERULAM AND RETURN ON THE SAME RO HERS LEFT TO PEGASUS STREET PICK UP PASSEN PASSENGERS, RIGHT TO FERNHAM DRIVE PICK U K UP PASSENGERS, LEFT TO R102 (GOPALAL HUR TO M27 (JABU NGCOBO) RIGHT TO OLD MAIN ROAE	ICK UP PASSENGERS CÓNTINUE ÓN R103, UTE. GERS LEFT TO PHOENIX HIGHWAY PCIK UP PASSENGERS, LEFT TO LENHAM DRIVE PICK BANS) RIGHT TO M27, LEFT RO IRELNAD
12.9	FROM PHOENIX PARTHENON PIC	K UP PASSENGERS RIGHT TO PHOE	N PICK UP PASSENGERS LEFT TO PANDORA STREE NIX HIGHWAY PICK UP PASSENGERS RIGHT TO R COMBE AND RETURN TO PHOENIX PLAZA TAXI RAN	102, LEFT TO SIPHOSETHU ROAD, LEFT TO
12.10	FROM PHOENIX PARTHENON PIO FLANDERS DRIV STREET, LEFT T RANK 39 IN DUR FROM BRAMFISI RANK 57 IN DUR	X UP PASSENGERS, RIGHT TOPHOE E, INTO M41, RIGHT INTO BRAMFISH O A B XUMA STREET INTO RANK NO. BAN HER ROAD LEFT TO GREY STREET LI BAN VERERE AVENUE RIGHT TO MARKET	N PICK UP PASSENGERS, LEFT TO PANDORA STRE INIX HIGHWAY PICK UP PASSENGERS, RIGHT TO R ER ROAD, LEFT TO SOLDIERS WAY LEFT TO DENN 79 IN DURBAN. EFT TO PRINCE EDWARD STREET TO RANK NO.39 ROAD RIGHT TO JOHANNES NKOSI STREET TO RA	1102, LEFT TO SIPHOSETHÜ ROAD, LEFT TO IS HURLEY STREET, LEFT TO INGCUCE IN DURBAN AND RETURN TO PHOENIX.

FROM BRAMFISHER ROAD INTO DAVID WEBSTER STREET RIGHT TO JULIUS NYERERE AVENUE, RIGHT TO MARKET ROAD TAXI RANKNO.250 AND RETURN TO PHOENIX.

		transport Department:		GAZETTE LGKZNG18-2020-DEC
R		Transport Province of KwaZulu-Natal		REGION: ALL
1)	Application Num	ber: APP0126481	2)	Gazette Number: LGKZNG18-2020-DEC
- /	Applicant: MH H ID NO. 81091256 Association: ST		4)	Applicant Address: HOUSE F40 TSHELIMNYAMA ROAD MARIANHILL 3601
	Existing Licence ID NO. NOT APP	• Holder: NOT APPLICABLE LICABLE	6)	Existing Licence Holder Address: NOT APPLICABLE
7)	Type of applicat	ion: NEW OPERATING LICENCE	8)	Operating Licence Number: NOTAVAILABLE
-,	Vehicle Type: Mi Region: DURBA		10)	1 X 15 (SEATED) + 0 (STANDING)
12.1		048150 - ST WENDOLINS TO DURBAN		
				ND ROAD) TURN RIGHT INTO N3 TURN LEFT INTO OLD DUCHT LISH MARKET, RIGHT INTO WARWICK AVENUE RANK NO.107 AND
	TURN LEFT INTC STREET, TURN L	OLD DUTCH ROAD, JOINING ALICE STREET TURN RIGHT I	NTO SOL SERVICE	R, TURN LEFT INTO M1 (RICHMOND ROAD) TURN RIGHT INTO N3 DIERS WAY, RIGHT INTO PINE STREET, TURN RIGHT INTO RUSSEL ROAD TO ENGLISH MARKET, RIGHT INTO WARWICK AVENUE
	RIGHT INTO N3,		, RIGHT S	TO LUGANDA, TURN LEFT INTO INTAKE ROAD, TURN LEFT M1 TURN SERVICE ROAD BEHIND ENGLISH MARKET, TURN LEFT INTO WENDOLINS TAXI RANK.
	SAVANNA DRIVE	:, TURN RIGHT INTO M1, TURN LEFT INTO HANS DETTMAN I O STAPLETON ROAD, TURN RIGHT M13, TURN LEFT INTO N BEHIND ENGLISH MARKET, RIGHT INTO WARWICK AVENUE	HIGHWAN N3, TURN	TO LUGANDA TURN RIGHT INTO THORNTREE AVENUE JOINING Y (M34) INTO LIMPUS ROAD, LEFT INTO (M5) UNDERWOOD ROAD, I LEFT INTO OLD DUTCH ROAD, RIGHT MARKET ROAD, RIGHT INK NO.107 AND BACK TO WELBEDATCH WEST AND ST
12.2	2206R621004R00	048151 - ST WENDOLINS - DURBAN VIA JACOBS		
	TURN RIGHT INT QUALITY STREE	O M1 (HIGGINSON HIGHWAY), TURN LEFT INTO SOUTH CO	AST ROA URN RIG	RN RIGHT INTO THORNTREE AVENUE JOINING SAVANNA DRIVE, AD (R102) TURN LEFT INTO BARRIER LANE, TURN LEFT INTO HT INTO M4 PROCEED TO DURBAN, TURN LEFT INTO SMITH JE AND RETURN TO ST WENDOLINS TAXI RANK.
12.3		0051171 - ST WENDOLINS TO PINETOWN		
	HOSPITAL ROAD LEFT INTO M1 (R RIGHT INTO ALE	I, LEFT INTO MARIANHILL HOSPITAL TAXI RANK AND BACK ICHMOND ROAD) TURN LEFT INTO WESTMEAD ROAD, TUR	INTO HO	ROAD) TURN LEFT INTO ABBOT FRANCIS ROAD, TURN RIGHT INTO SPITAL ROAD, TURN LEFT INTO ABBOT FRANCIS ROAD, TURN INTO CIRCUIT ROAD, TURN RIGHT INTO CLARK ROAD, TURN GOLD MAIN ROAD, TURN RIGHT INTO ANDERSON ROAD STRAIGHT
	ROAD), TURN LE HOSPITAL ROAD INTO CIRCUIT RO	FT INTO ABBOT FRANCIS ROAD, TURN RIGHT INTO HOSPI , TURN LEFT INTO ABBOT FRANCIS ROAD, TURN LEFT INTO JAD, TURN RIGHT INTO CLARK ROAD, TURN RIGHT INTO AN N RIGHT INTO ANDERSON ROAD STRAIGHT INTO ANDERS	TAL ROAD O M1 (RIC LEXANDE	URN RIGHT INTO INTAKE ROAD, TURN LEFT INTO M1 (RICHMOND D, LEFT INTO MARIANHILL HOSPITAL TAXI RANK AND BACK INTO CHMOND ROAD) TURN LEFT INTO WESTMEAD ROAD, TURN RIGHT ER ROAD, TURN LEFT INTO M1 (RICHMOND ROAD) BECOMING OLD RANK AND BACK TO KLAARWATER TAXI RANK AND ST
	INTO M1 (RICHM RANK AND BACK WESTMEAD ROA (RICHMOND ROA	OND ROAD), TURN LEFT INTO ABBOT FRANCIS ROAD, TUR (INTO HOSPITAL ROAD, TURN LEFT INTO ABBOT FRANCIS \D, TURN RIGHT INTO CIRCUIT ROAD, TURN RIGHT INTO CI	N RIGHT ROAD, T ARK RO SON ROA	ROAD TO LUGANDA, TURN LEFT INTO INTAKE ROAD, TURN LEFT INTO HOSPITAL ROAD, LEFT INTO MARIANHILL HOSPITAL TAXI URN LEFT INTO M1 (RICHMOND ROAD) TURN LEFT INTO AD, TURN RIGHT INTO ALEXANDER ROAD, TURN LEFT INTO M1 AD STRAIGHT INTO ANDERSON TAXI RANK AND BACK INTO
	TURN LEFT INTO HOSPITAL TAXI F INTO WESTMEAU) M1 (RICHMOND ROAD) TURN LEFT INTO ABBOT FRANCIS RANK AND BACK INTO HOSPITAL ROAD, TURN LEFT INTO A	ROAD, TI BBOT FF	RN RIGHT TO THORNTREE AVENUE JOINING SAVANNA DRIVE, URN RIGHT INTO HOSPITAL ROAD, LEFT INTO MARIANHILL RANCIS ROAD, TURN LEFT INTO M1 (RICHMOND ROAD) TURN LEFT IK ROAD, TURN RIGHT INTO ALEXANDER ROAD, TURN LEFT INTO
12.4		0048152 - ST WENDOLINS TO ISIPINGO		
12.5	TURN RIGHT INT OLD MAIN ROAD		AST ROA	RN RIGHT INTO THORNTREE AVENUE JOINING SAVANNA DRIVE, ID (R102) TURN LEFT INTO PRINCE MCWAYIZENI DRIVE, LEFT INTO WELBEDATCH WEST AND ST WENDOLINS TAXI RANK.
12.3	FROM ST WEND	OLINS TAXI RANK TURN LEFT TO M1, PICK UP PASSENGER R ROAD (NO PICK UP OF PASSENGERS), AND RIGHT TO SH I TURN RIGHT TO RANK NO 109 OPPOSITE RK KHAN HOSPI	ALLCRO	TO HANS DETMAN HIGHWAY (M34), PICK UP PASSENGERS, RIGHT SS ROAD, LEFT TO RK KHAN CIRCLE, SET DOWN PASSSENGERS RETURN ON THE SAME ROUTE TO ST WENDOLINS TAXI RANK
	FROM ST WEND			KHAN CIRCLE, ONLY SETTING DOWN OF PASSENGERS, RIGHT TO WENDOLINS TAXI RANK.

		transport Department: Transport Province of KwaZulu-Natal		GAZETTE LGKZNG18-2020-DEC REGION: ALL
1) 3)	Applicant: SK N ID NO. 7401275		2) 4)	Gazette Number: LGKZNG18-2020-DEC Applicant Address: 146 GREENBURY DRIVE GREENBURY PHOENIX 4068
5)	Existing Licence ID NO. NOT APF	e Holder: NOT APPLICABLE PLICABLE	6)	Existing Licence Holder Address: NOT APPLICABLE
7)	Type of applicat	ion: NEW OPERATING LICENCE	8)	Operating Licence Number: 1262794
9)	Vehicle Type: M		10)	1 X 9-16 (SEATED) + 0 (STANDING)
11)	Region: GREAT		10)	
12.1	FROM PHOENIX PHOENIX HIGHV PASSENGERS, L UP PASSENGER	VAY, PICK UP PASSENGERS, RIGHT TO LONG BURY, P LEFT TO FERNHAM DRIE, PICK UP PASSENGERS INTO	ICK UP PASSE INDUSTRIAL F S RIGHT TO PI	EFT TO LONGCROFT ROAD, PICK UP PASSENGERS, RIGHT TO INGERS, CROSS PHOENIX HIGHWAY TO LENHAM DRIVE PICK UP PARK DRIVE PICK UP PASSENGERS LEFT TO HUNSLET DRIVE PICK HOENIX HIGHWAY, PICK UP PASSENGERS TO HILLHEAD DRIVE
12.2	KZPRERC2759447 - INNER CIRCLE UNIT 1, 2, 3, 4, 7 AND 8 FROM PHOEMIX TAXI RANK NO.86, LEFT TO LONGCROFT PICK UP PASSENGERS, RIGHT TO PHOENIX HIGHWAY PICK UP PASSENGERS, RIGHT TO RIDGECRORT DRIVE PICK UP PASSENGERS, RIGHT TO LONGBURRY DRIVE PICK UP PASSENGERS, LEFT TO CROFTBURY DRIVE PICK UP PASSENGERS, LEFT TO EASTBURY DRIVE PICK UP PASSENGERS, RIGHT TO WHITE HOUSE SHOPPING CENTRE. FROM WHITE HOUSE SHOPPING CENTRE INTO R103 LEFT INTO PHOENIX HIGHWAY, LEFT TO GREENBURY DRIVE, LEFT TO DALEVIEW DRIVE, LEFT TO STONEBRIDGE DRIVE, LEFT TO RISEGATE DRIVE, LEFT TO STONEBRIDGE DRIVE AGAIN, RIGHT TO GREENBURY DRIVE, LEFT TO TOWER ROAD, LEFT TO CARDINAL ROAD, RIGHT TO STONEBRIDGE DRIVE, LEFT TO ACARA STREET, LEFT TO STONEBRIDGE DRIVE, LEFT TO PHOENIX HIGHWAY, RIGHT TO PHOENIX PLAZA TAXI RANK NO.86.			
12.3	KZPRERC2759496 - INNER CIRCLE UNIT 1, 2, 3, 4, 5, 6, 7, 8, 9, 10, 11, 12 AND 13 FROM PHOENIX TAXI RANK NO. 86 TO PANDORA ROAD, RIGHT TO LONGCROFT PICK UP PASSENGERS, RIGHT TO LONGBURY DRIVE PICK UP PASSENGERS, INTO LENHAM DRIVE PICK UP PASSENGERS, LEFT TO WHETSTONE DRIVE, PICK UP PASSENGERS, LEFT TO BROOKSTONE DRIVE PIC UP PASSENGERS AND RETURN AT THE CLINIC, PICK UP PASSENGERS, LEFT TO FERNHAM DRIVE PICK UP PASSENGERS, LEFT TO PHOENIX INDUTRIAL PARK PICK UP PASSENGERS RIGHT TO PHOENIX HIGHWAY PICK UP PASSENGERS LEFT TO CLAYFIELD DRIVE PICK UP PASSENGERS, LEFT TO CRANBROOK DRIVE PICK UP PASSENGERS, RIGHT TO ROCKFORD DRIVE, LEFT TO REDBURY DRIVE, LEFT TO RUSTON PLACE PICK UP PASSENGERS, LEFT TO PHOENIX HIGHWAY PICK UP PASSENGERS, RIGHT TO RI3 INTO WHITE HOUSE AND RETURN ON THE SAME ROUTE.			
12.4				
12.5	KZPRERC2759594 - PALM VIEW ROUTE INNER CIRCLE UNIT 20, 21, 23 AND 25 FROM PHOENIX PLAZA TAXI RANK NO.86 LEFT TO PERGUSUS ROAD PICK UP PASSENGERS, RIGHT TO PHOENIX HIGHWAY PICK UP PASSENGERS, LEFT TO HANNAFORD DRIVE PICK UP PASSENGERS, RIGHT TO CANEHAVEN DRIVE PICK UP PASSENGERS, RIGHT TO JG CHAMPION DRIVE PICK UP PASSENGERS, LEFT TO PALMVIEW DRIVE PICK UP PASSENGERS, RIGHT TO TRENANCE PARK DRIVE PICK UP PASSENGERS, LEFT TO CENTRAL PARK DRIVE PICK UP PASSENGERS LEFT TO PALMVIEW DRIVE PICK UP PASSENGERS RIGHT TO JG CHAMPION DRIVE PICK UP PASSENGERS, LEFT TO CANEHAVEN DRIVE PICK UP PASSENGERS, LEFT TO PALMVIEW DRIVE PICK UP PASSENGERS RIGHT TO JG CHAMPION DRIVE PICK UP PASSENGERS, LEFT TO CANEHAVEN DRIVE PICK UP DASSENGERS, LEFT TO PANDORA ROAD TO PHOENIX TAXI RANK NO.86 IN PHOENIX HIGHWAY PICK UP PASSENGERS, LEFT TO LONGCROFT, RIGHT TO PANDORA ROAD TO PHOENIX TAXI RANK NO.86 IN PHOENIX PLAZA.			
12.6	KZPRERC2759643 - TERRANCE MANOR ROUTE UNTI 15, 19, 20, 23 AND 24 FROM PHOENIX PLAZA RANK NO.86 PICK UP PASSENGERS, RIGHT TO PANDORA ROAD PICK UP PASSENGERS RIGHT TO PHARTHENON STREET PICH UP PASSENGERS RIGHT TO CHARTFORD DRIVE PICK UP PASSENGERS, RIGHT TO CHARTFORD DRIVE PICK UP PASSENGERS, LEFT TO SUNFORD DRIVE PICK UP PASSENGERS, RIGHT TO ALLENFORD DRIVE PICK UP PASSENGERS, LEFT TO DIPSIDE ROAD PICK UP PASSENGERS, LEFT TO HANNAFORD DRIVE PICK UP PASSENGERS, LEFT TO CANEHAVEN DRIVE PICK UP PASSENGERS, INTO BROOKDALE DRIVE PICKUP PASSENGERS, LEFT TO CARDHAM DRIVE AND RETURN ON CARDHAM DRIVE TO JOIN CRESTBROOK DRIVE, LEFT TO PALMVIEW DRIVE PICK UP PASSENGERS, LEFT TO CARDHAM DRIVE PICK UP PASSENGERS, RIGHT TO CENTRAL PARK DRIVE PICKUP PASSENGERS, RIGHT TOPALMVIEW DRIVE PICKUP PASSENGERS, RIGHT TO CRESTBROOK DRIVE PICK UP PASSENGERS, LEFT TO BROOKDALE DRIVE PICK UP PASSENGERS TO CANEHAVEN DRIVE PICK UP PASSENGERS, RIGHT TO CRESTBROOK DRIVE VP DRUVE PICKUP PASSENGERS, RIGHT TOPALMVIEW DRIVE PICKUP PASSENGERS, RIGHT TO CRESTBROOK DRIVE PICK UP PASSENGERS, LEFT TO BROOKDALE DRIVE PICK UP PASSENGERS TO CANEHAVEN DRIVE PICK UP PASSENGERS, RIGHT TO HANNAFORD DRIVE PICK UP PASSENGERS, RIGHT TO PHOENIX HIGHWAY, PICK UP PASSENGERS, LEFT TO LONGCROFT, RIGHT TO PANDORA STREET TO PHOENIX TAXI RANK NO.86 IN PHOENIX HAZA.			
12.7	FROM PHOENIX HIGHWAY PICK RUDMORE DRIV PASSENGERS, I PICK UP PASSE HANNAFORD DF	UP PASSENGERS, LEFT TO STANMORE DRIVE PICK UP E PICK UP PASSENGERS, LEFT TO FORESTHAVEN DR LEFT TO JG CHAMPION PICK UP PASSENGERS, LEFT NGERS, LEFT TO CANEHAVEN DRIVE PICK UP PASSEN	P PASSENGEF IVE PICK UP F O CANEHAVE IGERS, LEFT 1	TO PARTHENON PICK UP PASSENGERS, RIGHT TO PHOENIX IS, LEFT TO GROVE END DRIVE PICK UP PASSENGERS, LEFT TO ASSENGERS, RIGHT TO VIEWHAVEN DRIVE PICK UP N DRIVE PICK UP PASSENGERS, LEFT TO FOREST HAVEN DRIVE FO FOREST HAVEN DRIVE PICK UP PASSENGERS, RIGHT TO PASSENGERS, LEFT TO LONGCROFT, RIGHT TO PANDORA ROAD

		transport Department: Transport Province of KwaZulu-Nata	al	GAZETTE LGKZNG18-2020-DEC REGION: ALL
12.8	FROM PHOENIX WHITEHOUSE P LEFT TO M27 (J/ PHOENIX TO VE FROM PHOENIX PASSENGERS F UP PASSENGERS STREET TAXI R/ RETURN ROUTE	ICK UP POINT, PICK UP PASSENGER: ABU NGCOBO DRIVE) INTO IRELAND RULAM (ALTERNATIVE ROUTE) TAXI RANK NO.86 PICK UP PASSENG NGHT TO INDUSTRIAL PARK PICK UP IS, LEFT TO JG CHAMPION DRIVE PIC ANK IN VERULAM.	X HIGHWAY PCIK UP PASSENGER, TO RANK NO S CONTINUE TO MT EDGECOMBE PICK UP POIN STREET VERULAM AND RETURN ON THE SAME BERS LEFT TO PEGASUS STREET PICK UP PASS PASSENGERS, RIGHT TO FERNHAM DRIVE PICH K UP PASSENGERS, LEFT TO R102 (GOPALAL H	T PICK UP PASSENGERS CONTINUE ON R103, ROUTE. ENGERS LEFT TO PHOENIX HIGHWAY PCIK UP (UP PASSENGERS, LEFT TO LENHAM DRIVE PICK URBANS) RIGHT TO M27, LEFT RO IRELNAD
12.9	FROM PHOENIX PARTHENON PIO	CK UP PASSENGERS RIGHT TO PHOE	A PICK UP PASSENGERS LEFT TO PANDORA STI ENIX HIGHWAY PICK UP PASSENGERS RIGHT TO COMBE AND RETURN TO PHOENIX PLAZA TAXI F	R102, LEFT TO SIPHOSETHU ROAD, LEFT TO
12.10	FROM PHOENIX PARTHENON PIC FLANDERS DRIV STREET, LEFT T RANK 39 IN DUF FROM BRAMFIS RANK 57 IN DUF FROM JULIUS N RANK 250 IN DU	CK UP PASSENGERS, RIGHT TOPHOE I/E, INTO M41, RIGHT INTO BRAMFISH O A B XUMA STREET INTO RANK NO. IBAN HER ROAD LEFT TO GREY STREET L IBAN YERERE AVENUE RIGHT TO MARKET RBAN HER ROAD INTO DAVID WEBSTER ST	EFT TO PRINCE EDWARD STREET TO RANK NO.	D R102, LEFT TO SIPHOSETHÚ ROAD, LEFT TO NNIS HURLEY STREET, LEFT TO INGCUCE 39 IN DURBAN AND RETURN TO PHOENIX. RANK 57 IN DURBAN AND RETURN TO PHOENIX.

		transport Department: Transport Province of KwaZulu-Natal		GAZETTE LGKZNG18-2020-DEC REGION: ALL	
1)	Application Nur	nber: APP0126483	2)	Gazette Number: LGKZNG18-2020-DEC	
3)	Applicant: BB M ID NO. 6606015	ΙΑΚΗΑΝΥΑ	4)	Applicant Address: 20 ROBINHOOD ROAD AMANZIMTOTI KWA-ZULU NATAL 4126	
5)	Existing Licenc ID NO. NOT APP	e Holder: NOT APPLICABLE PLICABLE	6)	Existing Licence Holder Address: NOT APPLICABLE	
7)	Type of applica	tion: NEW OPERATING LICENCE	8)	Operating Licence Number: NOTAVAILABLE	
9)	Vehicle Type: N	IINIBUS	10)	1 X 15 (SEATED) + 0 (STANDING)	
11)	Region: NINGIZ	MU 1			
12.2	 FROM APPROVED TAXI RANK SITUATED AT RAINBOW PARK ILLOVU TOWNSHIP SITUATED ALONG R603 PASS ILLOVU PROJECT MUNICIPALITY OFFICES, TURN LEFT INTO ROAD 1045, AND TURN LEFT INTO R603. TURN RIGHT INTO D995(SHELENI ROAD), PASS OLD AGRICULTURAL OFFICES, TURN LEFT INTO MORD FIND MOSS KOLNIK ROAD ALONG THE SAME ROAD. TURN LEFT INTO N2 FREEWAY TURN LEFT INTO MAD, NORTH BOUND), TURN LEFT INTO MORE ROAD TURN RIGHT INTO WARWICK AVENUE RIGHT INTO WEST STREET RIGHT INTO BROAD STREET AND RIGHT INTO STREET TURN RIGHT INTO RUSSEL STREET, TURN LEFT INTO ALEXANDRA STREET WHERE ADAMS TAXI RANK IS SITUATED AND RETURN. (NO PICKING UP OF PASSENGERS ON WEST STREET). 2209WC2206LS00053549 - ILLOVO TOWNSHIP TO PROSPECTION FROM APPROVED TAXI RANK SITUATED AT RAINBOW PARK ILLOVU TOWNSHIP, ALONG R603 TURN LEFT INTO ROAD 10570 AND CROSS ILLOVU 7 (GRAVEL ROAD) AND TURN LEFT INTO ROAD 10160 AND TURN RIGHT INTO R603 PASS KWA SHOZI STORE TURN RIGHT INTO M37, PASS SHALENI ROAD (D995) PASS WOODHOUSE STORE INTO MOSS KOLNIK ROAD, CROSS N2 BRIDGE AND TURN LEFT INTO RIGHT INTO M37, PASS SHALENI ROAD (D995) PASS UMBONGITWINI RIVER AND FIND PROSPECTION ROAD PASS HOME AFFAIRS OFFICES ON THE LEFT HAND SIDE CROSS THE ROBOTS AT THE CROSS SECTION OF JOINER ROAD AND PROSPECTION ROAD PASS KORDING ROAD PASS HOME AFFAIRS OFFICES ON THE LEFT HAND SIDE CROSS THE ROBOTS AT THE CROSS SECTION OF JOINER ROAD AND PROSPECTION ROAD PASS HOME AFFAIRS OFFICES ON THE LEFT HAND SIDE CROSS THE ROBOTS AT THE CROSS SECTION OF JOINER ROAD AND PROPECTION ROAD, TURN RIGHT INTO EAST THE AVE, PASS CALTEX GARAGE ON THE LEFT HAND SIDE AND TURN RIGHT INTO JOINER ROAD SUBROUNDING TOYOTA MANUFACTURING COUNTRY AND TURN LEFT INTO PROSPECTION ROAD AND FARCTURING COUNTRY AND TURN LEFT INTO PROSPECTION ROAD AND FARCTURING COUNTRY AND TURN LEFT INTO PROSPECTION ROAD AND FARCTURING COUNTRY AND TURN LEFT INTO PROSPECTION ROAD AND FARCTURING COUNTRY AND TURN LEFT INTO PROSPECTION ROAD AND FARCTURING COUNTRY AND TURN LEFT INTO PROSPECTION ROAD AND FARCTURING COU				
12.3	2209WC2206QO00053548 - ILLOVO TOWNSHIP TO AMANZIMTOTI. FROM APPROVED TAXI RANK AT RAINBOW PARK SITUATED ALONG R603 IN ILLOVU TOWNSHIP, TURN LEFT INTO ROAD 10570 AND CROSS ILLOVO 7 ROAD AND TURN RIGHT INTO 10080 AND CONTINUE INTO ROAD 83803 AND UNNAMED GRAVEL ROAD AND TURN RIGHT INTO SEADONE ROAD PASS BHEKULWANDLE RESERVE AND TURN LEFT INTO SCHOOL ROAD, CROSS N2 FREEWAY BRIDGE AND LEFT INTO KINGSWAY ROAD AND TURN RIGHT INTO AN APPROVED TAXI RANK IN AMANZIMTOTI NEAR RAILWAY STATION AND RETURN.				
12.4	2209WC2209WC00053545 - ILLOVO TOWNSHIP - ISIPINGO FROM ILLOVU TAXI RANK SITUATED AT RAINBOW PARK IN ILLOVU TOWNSHIP ALONG R603, TURN LEFT INTO ROAD 10570 AND CROSS ILLOVU 7 (GRAVEL ROAD) AND TURN LEFT INTO 10163 AND TURN RIGHT INTO R603 AND TURN RIGHT INTO 10080 AND TURN LEFT INTO 10070 AND TURN RIGHT INTO M37, PASS SHELENI ROAD (D995) AND PASS WOODHOUSE STORE. TURN LEFT INTO MASON ROAD, TURN RIGHT INTO OLD SOUTH COAST ROAD, PASS KWA MBONGWA STORES, CROSS UMBONGITWINI BRIDGE AND CROSS ROBOTS AND THE INTERSECTION OF M35 AND OLD SOUTH COAST ROAD, CROSS THE ROBOTS AT PLAT DRIVE AND OLD SOUTH COAST ROAD AND TURN LEFT AT THE ROBOTS AT PARDY ROAD AND TURN RIGHT INTO HILLVIEW ROAD AND TURN LEFT INTO HILLVIEW PLACE WHERE AN APPROVED TAXI IS SITUATED AND RETURN.				
12.5	FROM APPROV 7 (GRAVEL ROA ILLOVU TOWNS TESTING GROU	.D) AND TURN LEFT INTO ROAD 10163 AND TURN RIGI HIP MUNICIPALITY OFFICES ON THE RIGHT HAND SID	HT INTO R603 A	ALONG R603 TURN LEFT INTO THE ROAD 10570 AND CROSS ILLOVU NND TURN RIGHT INTO 10080 AND TURN LEFT INTO R603, PASS IN GARAGE ON THE RIGHT HAND SIDE , PASS WINKLESPRUIT OAD ON THE ROBOTS, AND TURN RIGHT INTO AN APPROVED TAXI	
12.6	FROM APPROV	200053551 - ILLOVU TOWNSHIP TO UMBUMBULU ED TAXI RANK IN ILLOVU TOWNSHIP PASS KWASHOZ H SCHOOL, AND TURN RIGHT INTO P725 ROAD LEAD		ADAM DIPPING TANK, PASS UMPUSHENI TRADING STORE PASS	

		transport Department: Transport Province of KwaZulu-Natal		GAZETTE LGKZNG18-2020-DEC REGION: ALL
1)	Application Num	nber: APP0126484	2)	Gazette Number: LGKZNG18-2020-DEC
-,	Applicant: BB M ID NO. 66060153 Association: ILL		4)	Applicant Address: 20 ROBINHOOD ROAD AMANZIMTOTI KWA-ZULU NATAL 4126
	Existing Licence ID NO. NOT APP	• Holder: NOT APPLICABLE LICABLE	6)	Existing Licence Holder Address: NOT APPLICABLE
7)	Type of applicat	ion: NEW OPERATING LICENCE	8)	Operating Licence Number: NOTAVAILABLE
9)	Vehicle Type: M	INIBUS	10)	1 X 15 (SEATED) + 0 (STANDING)
	Region: NINGIZI	MU 1		
12.1	2209WC2206LS0	0053543 - ILLOVU TOWNSHIP TO DURBAN.		
	FROM APPROVED TAXI RANK SITUATED AT RAINBOW PARK ILLOVU TOWNSHIP SITUATED ALONG R603 PASS ILLOVU PROJECT MUNICIPALITY OFFICES, TURN LEFT INTO ROAD 1045, AND TURN LEFT INTO R603. TURN RIGHT INTO D995(SHELENI ROAD), PASS OLD AGRICULTURAL OFFICES, TURN LEFT INTO M37 AND FIND MOSS KOLNIK ROAD ALONG THE SAME ROAD. TURN LEFT INTO N2 FREEWAY TURN LEFT INTO M4 (NORTH BOUND), TURN LEFT INTO MOORE ROAD TURN RIGHT INTO WARWICK AVENUE RIGHT INTO BROAD STREET AND RIGHT INTO SMITH STREET TURN RIGHT INTO RUSSEL STREET, TURN LEFT INTO ALEXANDRA STREET WHERE ADAMS TAXI RANK IS SITUATED AND RETURN. (NO PICKING UP OF PASSENGERS ON WEST STREET).			
12.2				
12.3	FROM APPROVE ROAD AND TURI BHEKULWANDLE	N RIGHT INTO 10080 AND CONTINUE INTO ROAD 83803 AND	UNNAM	TOWNSHIP, TURN LEFT INTO ROAD 10570 AND CROSS ILLOVO 7 ED GRAVEL ROAD AND TURN RIGHT INTO SEADONE ROAD PASS WAY BRIDGE AND LEFT INTO KINGSWAY ROAD AND TURN RIGHT FURN.
12.4	2209WC2209WC00053545 - ILLOVO TOWNSHIP - ISIPINGO FROM ILLOVU TAXI RANK SITUATED AT RAINBOW PARK IN ILLOVU TOWNSHIP ALONG R603, TURN LEFT INTO ROAD 10570 AND CROSS ILLOVU 7 (GRAVEL ROAD) AND TURN LEFT INTO 10163 AND TURN RIGHT INTO R603 AND TURN RIGHT INTO 10080 AND TURN LEFT INTO 10070 AND TURN RIGHT INTO M37, PASS SHELENI ROAD (D995) AND PASS WOODHOUSE STORE. TURN LEFT INTO MASON ROAD, TURN RIGHT INTO OLD SOUTH COAST ROAD, PASS KWA MBONGWA STORES, CROSS UMBONGITWINI BRIDGE AND CROSS ROBOTS AND THE INTERSECTION OF M35 AND OLD SOUTH COAST ROAD, CROSS THE ROBOTS AT PLAT DRIVE AND OLD SOUTH COAST ROAD AND TURN LEFT AT THE ROBOTS AT PARDY ROAD AND TURN RIGHT INTO HILLVIEW ROAD AND TURN LEFT INTO HILLVIEW PLACE WHERE AN APPROVED TAXI IS SITUATED AND RETURN.			
12.5	2209WC2209WC00053550 - ILLOVO TOWNSHIP TO WINKLESPRUIT FROM APPROVED TAXI RANK SITUATED AT RAINBOW PARK IN ILLOVU TOWNSHIP ALONG R603 TURN LEFT INTO THE ROAD 10570 AND CROSS ILLOVU 7 (GRAVEL ROAD) AND TURN LEFT INTO ROAD 10163 AND TURN RIGHT INTO R603 AND TURN RIGHT INTO 10080 AND TURN LEFT INTO R603, PASS ILLOVU TOWNSHIP MUNICIPALITY OFFICES ON THE RIGHT HAND SIDE, PASS ENGEN GARAGE ON THE RIGHT HAND SIDE, PASS WINKLESPRUIT TESTING GROUNDS ON THE LEFT HAND SIDE AND TURN RIGHT INTO KINGSWAY ROAD ON THE ROBOTS, AND TURN RIGHT INTO AN APPROVED TAXI RANK OPPOSITE PICK 'N PAY SHOPPING CENTRE AND RETURN.			
12.6	FROM APPROVE	00053551 - ILLOVU TOWNSHIP TO UMBUMBULU ED TAXI RANK IN ILLOVU TOWNSHIP PASS KWASHOZI STOF H SCHOOL, AND TURN RIGHT INTO P725 ROAD LEADING IN		ADAM DIPPING TANK, PASS UMPUSHENI TRADING STORE PASS JMBULU RANK AND RETURN.

		transport Department: Transport Province of KwaZulu-Natal		GAZETTE LGKZNG18-2020-DEC REGION: ALL
1)	Application Nur	nber: APP0126485	2)	Gazette Number: LGKZNG18-2020-DEC
3)	Applicant: BB M ID NO. 66060155 Association: ILI		4)	Applicant Address: 20 ROBINHOOD ROAD AMANZIMTOTI KWA-ZULU NATAL 4126
5)	Existing Licenc ID NO. NOT APP	e Holder: NOT APPLICABLE PLICABLE	6)	Existing Licence Holder Address: NOT APPLICABLE
7)	Type of applica	tion: NEW OPERATING LICENCE	8)	Operating Licence Number: NOTAVAILABLE
9)	Vehicle Type: N	IINIBUS	10)	1 X 14 (SEATED) + 0 (STANDING)
11)	Region: NINGIZ	MU 1		
12.2	 FROM APPROVED TAXI RANK SITUATED AT RAINBOW PARK ILLOVU TOWNSHIP SITUATED ALONG R603 PASS ILLOVU PROJECT MUNICIPALITY OFFICES, TURN LEFT INTO ROAD 1045, AND TURN LEFT INTO R603. TURN NIGHT INTO D995(SHELENI ROAD), PASS OLD AGRICULTURAL OFFICES, TURN LEFT INTO MOORE ROAD TURN LEFT INTO MOSS KOLNIK ROAD ALONG THE SAME ROAD. TURN LEFT INTO REPEWAY TURN LEFT INTO MOORE ROAD TURN RIGHT INTO WARWICK AVENUE RIGHT INTO WEST STREET RIGHT INTO BROAD STREET AND RIGHT INTO SMITH STREET TURN RIGHT INTO RUSSEL STREET, TURN LEFT INTO ALEXANDRA STREET WHERE ADAMS TAXI RANK IS SITUATED AND RETURN. (NO PICKING UP OF PASSENGERS ON WEST STREET). 2209WC2206LS00053549 - ILLOVO TOWNSHIP TO PROSPECTION FROM APPROVED TAXI RANK SITUATED AT RAINBOW PARK ILLOVU TOWNSHIP, ALONG R603 TURN LEFT INTO ROAD 10570 AND CROSS ILLOVU 7 (GRAVEL ROAD) AND TURN LEFT INTO ROAD 10160 AND TURN RIGHT INTO R603 PASS KWA SHOZI STORE TURN RIGHT INTO M37, PASS SHALENI ROAD (D995) PASS WOODHOUSE STORE INTO MOSS KOLNIK ROAD, CROSS N2 BRIDGE AND TURN LEFT INTO KINGSWAY ROAD, PASS KINGSWAY HOSS STORE INTO MOSS KOLNIK ROAD, AND PROSPECTION ROAD PASS HOME AFFAIRS OFFICES ON THE LEFT HAND SIDE CROSS THE ROAD AND PROSPECTION ROAD PASS SUBDONG AND TURN RIGHT INTO MOS PASS CALTEX GARAGE ON THE LEFT HAND SIDE AND TURN RIGHT INTO JOINER ROAD AND PROSPECTION ROAD, TURN RIGHT INTO EAST THE AVE, PASS CALTEX GARAGE ON THE LEFT HAND SIDE AND TURN RIGHT INTO JOINER ROAD SUBROUNDING TOYTA MANUFACTURING COUNTRY AND TURN LEFT INTO PROSPECTION ROAD AND TURN RIGHT INTO JOINER ROAD SUBROUNDING AFFAIRS OFFICES AND RETY HAVE, PASS CALTEX GARAGE ON THE LEFT HAND SIDE AND TURN RIGHT INTO JOINER ROAD SUBRONDING ROAD, TURN RIGHT INTO EAST THE AVE, PASS CALTEX GARAGE ON THE LEFT HAND SIDE AND TURN RIGHT INTO JOINER ROAD SUBROUNDING TOYTA MANUFACTURING COUNTRY AND TURN LEFT INTO PROSPECTION ROAD AND PROSPECTION ROAD AND TURN RIGHT INTO AND TURN LEFT INTO PROSPECTION ROAD AND TURN RIGHT INTO AND TURN LEFT INTO PROSPECTION ROAD AND TURN RIGHT INTO AND TU			
12.3	FROM APPROVI ROAD AND TUR BHEKULWANDL	N RIGHT INTO 10080 AND CONTINUE INTO ROAD 8380	03 AND UNNAM ROSS N2 FREE	I TOWNSHIP, TURN LEFT INTO ROAD 10570 AND CROSS ILLOVO 7 ED GRAVEL ROAD AND TURN RIGHT INTO SEADONE ROAD PASS WAY BRIDGE AND LEFT INTO KINGSWAY ROAD AND TURN RIGHT TURN.
12.4	2209WC2209WC00053545 - ILLOVO TOWNSHIP - ISIPINGO FROM ILLOVU TAXI RANK SITUATED AT RAINBOW PARK IN ILLOVU TOWNSHIP ALONG R603, TURN LEFT INTO ROAD 10570 AND CROSS ILLOVU 7 (GRAVEL ROAD) AND TURN LEFT INTO 10163 AND TURN RIGHT INTO R603 AND TURN RIGHT INTO 10080 AND TURN LEFT INTO 10070 AND TURN RIGHT INTO M37, PASS SHELENI ROAD (D995) AND PASS WOODHOUSE STORE. TURN LEFT INTO MASON ROAD, TURN RIGHT INTO OLD SOUTH COAST ROAD, PASS KWA MBONGWA STORES, CROSS UMBONGITWINI BRIDGE AND CROSS ROBOTS AND THE INTERSECTION OF M35 AND OLD SOUTH COAST ROAD, CROSS THE ROBOTS AT PLAT DRIVE AND OLD SOUTH COAST ROAD AND TURN LEFT INTO MOTOS AT PARDY ROAD AND TURN RIGHT INTO HILLVIEW ROAD AND TURN LEFT INTO HILLVIEW PLACE WHERE AN APPROVED TAXI IS SITUATED AND RETURN.			
12.5	2209WC2009S3550 - ILLOVO TOWNSHIP TO WINKLESPRUIT FROM APPROVED TAXI RS STUATED AND RETORN. 7 (GRAVEL ROAD) AND TURN LEFT INTO ROAD 10163 AND TURN RIGHT INTO R603 AND TURN RIGHT INTO 10080 AND TURN LEFT INTO R603, PASS ILLOVU TOWNSHIP MUNICIPALITY OFFICES ON THE RIGHT HAND SIDE, PASS ENGEN GARAGE ON THE RIGHT HAND SIDE, PASS WINKLESPRUIT TESTING GROUNDS ON THE LEFT HAND SIDE AND TURN RIGHT INTO KINGSWAY ROAD ON THE ROBOTS, AND TURN RIGHT INTO AN APPROVED TAXI RANK OPPOSITE PICK 'N PAY SHOPPING CENTRE AND RETURN.			
12.6	FROM APPROV	200053551 - ILLOVU TOWNSHIP TO UMBUMBULU ED TAXI RANK IN ILLOVU TOWNSHIP PASS KWASHOZ H SCHOOL, AND TURN RIGHT INTO P725 ROAD LEAD		ADAM DIPPING TANK, PASS UMPUSHENI TRADING STORE PASS

	bepartment: Transport Province of Kwa			GAZETTE LGKZNG18-2020-DEC REGION: ALL	
1)	Application Number: APP0126486		2)	Gazette Number: LGKZNG18-2020-DEC	
3)	Applicant: BB MAKHANYA ID NO. 6606015389081 Association: ILLOVU ADAMS TAXI AS		4)	Applicant Address: 20 ROBINHOOD ROAD AMANZIMTOTI KWA-ZULU NATAL 4126	
5)	Existing Licence Holder: NOT APPLIC ID NO. NOT APPLICABLE	CABLE	6)	Existing Licence Holder Address: NOT APPLICABLE	
7)	Type of application: NEW OPERATIN	G LICENCE	B)	Operating Licence Number: NOTAVAILABLE	
9)	Vehicle Type: MINIBUS	-	10)	1 X 15 (SEATED) + 0 (STANDING)	
11)	Region: NINGIZMU 1				
12.2	OFFICES, TURN LEFT INTO ROAD 1045, AND TURN LEFT INTO R603. TURN RIGHT INTO D995(SHELENI ROAD), PASS OLD AGRICULTURAL OFFICES, TURN LEFT INTO M37 AND FIND MOSS KOLNIK ROAD ALONG THE SAME ROAD. TURN LEFT INTO N2 FREEWAY TURN LEFT INTO M4 (NORTH BOUND), TURN LEFT INTO MOORE ROAD TURN RIGHT INTO WARWICK AVENUE RIGHT INTO WEST STREET RIGHT INTO BROAD STREET AND RIGHT INTO SMITH STREET TURN RIGHT INTO RUSSEL STREET, TURN LEFT INTO ALEXANDRA STREET WHERE ADAMS TAXI RANK IS SITUATED AND RETURN. (NO PICKING UP OF PASSENGERS ON WEST STREET). 2209WC2206LS00053549 - ILLOVO TOWNSHIP TO PROSPECTION FROM APPROVED TAXI RANK SITUATED AT RAINBOW PARK ILLOVU TOWNSHIP, ALONG R603 TURN LEFT INTO ROAD 10570 AND CROSS ILLOVU 7 (GRAVEL ROAD) AND TURN LEFT INTO ROAD 10160 AND TURN RIGHT INTO R603 PASS KWA SHOZI STORE TURN RIGHT INTO M37, PASS SHALENI ROAD (D995) PASS WOODHOUSE STORE INTO MOSS KOLNIK ROAD, CROSS NUE BRIDGE AND TURN LEFT INTO KINGSWAY ROAD, PASS KWAY HOSPITAL AND CROSS UMBONGITWINI RIVER AND FIND PROSPECTION ROAD PASS HOME AFFAIRS OFFICES ON THE LEFT HAND SIDE CROSS THE ROBOTS AT THE CROSS SECTION OF JOINER ROAD AND PROSPECTION ROAD, TURN RIGHT INTO R603 PASS KWA SHOZI STORE TURN RIGHT INTO M37, PASS SHALENI ROAD CROSS UMBONGITWINI RIVER AND FIND PROSPECTION ROAD PASS HOME AFFAIRS OFFICES ON THE LEFT HAND SIDE CROSS THE ROBOTS AT THE CROSS SECTION OF JOINER ROAD AND PROSPECTION ROAD, TURN RIGHT INTO EAST THE AVE, PASS CALTES GRAGE ON THE LEFT HAND SIDE AND TURN RIGHT INTO JOINER ROAD AND PROSPECTION ROAD, TURN RIGHT INTO EAST THE AVE, PASS CALTES GRAGE ON THE LEFT HAND SIDE AND TURN RIGHT INTO JOINER ROAD AND PROSPECTION ROAD, TURN RIGHT INTO EAST THE AVE, PASS CALTES GRAGE ON THE LEFT HAND SIDE AND TURN RIGHT INTO JOINER ROAD AND PROSPECTION ROAD, TURN RIGHT INTO EAST THE AVE, PASS CALTES GRAGE ON THE LEFT HAND SIDE AND TURN RIGHT INTO JOINER ROAD AND PROSPECTION ROAD, TURN RIGHT INTO EAST THE AVE, PASS CALTES GRAGE ON THE				
12.3	ROAD AND TURN RIGHT INTO 10080 AN	/NSHIP TO AMANZIMTOTI. 30W PARK SITUATED ALONG R603 IN IL ID CONTINUE INTO ROAD 83803 AND UI LEFT INTO SCHOOL ROAD, CROSS N2 I	LOVU NNAM FREE	TOWNSHIP, TURN LEFT INTO ROAD 10570 AND CROSS ILLOVO 7 ED GRAVEL ROAD AND TURN RIGHT INTO SEADONE ROAD PASS WAY BRIDGE AND LEFT INTO KINGSWAY ROAD AND TURN RIGHT	
12.4	INTO AN APPROVED TAXI RANK IN AMAIAZIMITOTI NEAR BAILWAY STATION AND RETORN. 2209WC2209WC00053545 - ILLOVO TOWNSHIP - ISIPINGO FROM ILLOVU TAXI RANK SITUATED AT RAINBOW PARK IN ILLOVU TOWNSHIP ALONG R603, TURN LEFT INTO ROAD 10570 AND CROSS ILLOVU 7 (GRAVEL ROAD) AND TURN LEFT INTO 10163 AND TURN RIGHT INTO R603 AND TURN RIGHT INTO 10080 AND TURN LEFT INTO 10070 AND TURN RIGHT INTO MASON ROAD, TURN LEFT INTO 10163 AND TURN RIGHT INTO R603 AND TURN RIGHT INTO 10080 AND TURN LEFT INTO 10070 AND TURN RIGHT INTO MASON ROAD, TURN LEFT INTO 10163 AND PARK IN ILLOVU TOWNSHIP ALONG R603, TURN LEFT INTO 10080 AND TURN LEFT INTO 10070 AND TURN RIGHT INTO MASON ROAD, TURN LEFT INTO 10163 AND PARS WOODHOUSE STORE. TURN LEFT INTO MASON ROAD, TURN RIGHT INTO OLD SOUTH COAST ROAD, PASS KWA MBONGWA STORES, CROSS UMBONGITWINI BRIDGE AND CROSS ROBOTS AND THE INTERSECTION OF M35 AND OLD SOUTH COAST ROAD, CROSS THE ROBOTS AT PLAT DRIVE AND OLD SOUTH COAST ROAD AND TURN LEFT AT THE ROBOTS AT PARDY ROAD AND TURN RIGHT INTO HILLYIEW ROAD AND TURN LEFT INTO HILLYIEW PLACE WHERE AN APPROVED TAXI IS SITUATED AND RETURN.				
12.5	7 (GRAVEL ROAD) AND TURN LEFT INT ILLOVU TOWNSHIP MUNICIPALITY OFFI	D AT RAINBOW PARK IN ILLOVU TOWNS O ROAD 10163 AND TURN RIGHT INTO F ICES ON THE RIGHT HAND SIDE, PASS I D SIDE AND TURN RIGHT INTO KINGSW	R603 A ENGE	LONG R603 TURN LEFT INTO THE ROAD 10570 AND CROSS ILLOVU IND TURN RIGHT INTO 10080 AND TURN LEFT INTO R603, PASS N GARAGE ON THE RIGHT HAND SIDE , PASS WINKLESPRUIT DAD ON THE ROBOTS, AND TURN RIGHT INTO AN APPROVED TAXI	
12.6	2209WC2209WC00053551 - ILLOVU TOW FROM APPROVED TAXI RANK IN ILLOVU SBUSISIWE HIGH SCHOOL, AND TURN	J TOWNSHIP PASS KWASHOZI STORE,	PASS UMB	ADAM DIPPING TANK, PASS UMPUSHENI TRADING STORE PASS JMBULU RANK AND RETURN.	

		transport		GAZETTE	
- 9		Department:		LGKZNG18-2020-DEC	
5	STATE STATE	Transport Province of KwaZulu-Natal		REGION: ALL	
1)	Application Nu	mber: APP0126492	2)	Gazette Number: LGKZNG18-2020-DEC	
3)	Applicant: SE S ID NO. 8704275 Association: FC		4)	Applicant Address: MPHUSHENI RESERVE ISIPINGO	
5)	Existing Licence ID NO. NOT AP	e Holder: NOT APPLICABLE PLICABLE	6)	4110 Existing Licence Holder Address: NOT APPLICABLE	
7)	Type of applica	tion: NEW OPERATING LICENCE	8)	Operating Licence Number: NOTAVAILABLE	
9)	Vehicle Type: N	/INIBUS	10)	1 X 15 (SEATED) + 0 (STANDING)	
11)	Region: NINGIZ	ZMU 1			
12.1	2206PT21004R0	00051023 - FOLWENI TO DURBAN			
	STARTING POINT ON D994, PASSING DEPARTMENT OF AGRICULTURE, NJAPHA STORE, ZAMAKAHLE STORE, CHARLES SABLEO HIGH SCHOOL, NATHANIEN HP SCHOOL, TURN RIGHT R603, LEFT M35, LEFT OLD MAIN ROAD, INTO JEFFELS ROAD, INTO WILCOX ROAD, PASS TRADE CENTRE, RIGHT R102/PROSPECTO ROAD, LEFT N2, LEFT INTO M4, LEFT MOORE ROAD, RIGHT WARWICK AVENUE, INTO UNIVERSITY AVENUE AND PROCEED TO THE UNIVERSITY CAR PARK RANK. RETURN TRIP. FROM UNIVERSITY AVENUE, TURN RIGHT LANCERS ROAD, LEFT WILLS ROAD, LEFT SYRINGA ROAD, LEFT BEREA ROAD, INTO WEST STREET, RIGHT PARK STREET, INTO M4 / INKOSI ALBERT LUTHULI HIGHWAY, LEFT N2, PASS DURBAN INTERNATIONAL AIRPORT, TURN RIGHT PROSPECTON ROAD, LEFT WILCOX ROAD, INTO JEFFELS ROAD, RIGHT M35, PASSING MALUKAZI TOWNSHIP, AFTER MBHOKODWENI BRIDGE, PICK AND DROP OFF PASSENGERS, LEFT NDABEZITHA ROAD AND RANK AT FOLWENI TAXI RANK.				
12.2	2206PT2202JB0	0051019 - 2. FOLWENI TO JACOBS.			
	FROM FOLWENI TAXI RANK ON NDABEZITHA ROAD, PROCEED ALONG NDABEZITHA ROAD, TURN RIGHT M35, TURN LEFT TO OLD MAIN ROAD, INTO JEFFELS ROAD, INTO WILCOX ROAD, PASS TRADE CENTRE, TURN RIGHT TO PROSPECTON ROAD, TURN LEFT INTO N2, PASS DURBAN INTERNATIONAL AIRPORT, LEFT INTO INKOSI ALBERT LUTHULI HIGHWAY, TURN OFF MEREWENT, RIGHT DURANTA ROAD, TURN LEFT LANSDOWNE ROAD, RIGHT LERWICK ROAD, LEFT CHAMBERLAIN ROAD, LEFT BLUFF ROAD, TURN RIGHT BLAFOUR ROAD, PROCEED STRAIGHT THEN TURN LEFT INTO TEAKWOOD ROAD, INTO JACOBS ROAD, TURN AROUND AT THE M4 INTERCHANGE, BACK ALONG BALFOUR ROAD, RIGHT INTO QUALITY STREET, LEFT M4 / INKOSI ALBERT LUTHULI HIGHWAY, LEFT N2, RIGHT PROSPECTON ROAD, LEFT OLD MAIN ROAD, RIGHT TO JADWAT STREET, INTO ISIPINGO TAXI RANK.				
12.3	2206PT2206MF	00051020 - 3. FOLWENI TO PROSPECTON.			
	FROM AN APPF ROAD, TURN R ROAD, LEFT OL	ROVED TAXI RANK IN FOLWENI, PROCEED ALON IGHT JEFFELS ROAD, INTO JOYNER ROAD, PASS D MAIN ROAD, RIGHT JADWAT STREET, TO AN A	G NDABEZITHA ROAL S TOYOTA COMPANY APPROVED RANK AT	D, TURN RIGHT M35, PROCEED ALONG M35, LEFT INTO OLD M. , TURN LEFT TO THE AVENUE EAST, TURN RIGHT PROSPECTO ISIPINGO.	AIN ON
12.4	2206PT2209WC00051018 - FOLWENI TO ISIPINGO FROM ISIPINGO RANK ON JADWAT STREET, RIGHT OLD MAIN ROAD, TURN RIGHT TO M35, PROCEED TOWARDS MALUKAZI TOWNSHIP. AFTER PASSING MBHOKODWENI BRIDGE, DROPPING AND PICKING OF PASSENGERS GOING TO FOLWENI, PASSING EMATSHENI AMHLOPHE, NSIMBINI, POLICE STATION, NKONKA RESERVE, DODOZA RESERVE, FOLWENI GARAGE, FOLWENI POLICE STATION, TURN LEFT NDABEZITHA ROAD, INTO FOLWENI TAXI RANK AND RETURN BACK ON THE SAME ROUTE.				
12.5	2206PT2209WC	00051021 - 4. FOLWENI TO WINKELSPRUIT.			
	ROAD, TURN R AMANZIMTOTI,	IGHT INTO KINGSWAY, OVER MBHOKODWENI BI	RIDGE, PASS ATHLON T THE WINKELSPRUIT	LEFT OLD MAIN ROAD, TURN RIGHT JEFFELS ROAD, INTO JOY NE PARK, KINGSWAY HOSPITAL, PROCEED ALONG R102, PASS T TESTING CENTRE, ALONG R102, BECOMING KINGSWAY, INTO	3
12.6	2206PT2209WC	00051022 - 5. GOLOKODO RESERVE TO ISIPINGO	C		
	FROM ISIPINGO TAXI RANK ON JADWAT STREET, TURN RIGHT OLD MAIN ROAD, TURN RIGHT M35, PASSING MALUKAZI TOWNSHIP, PROCEED ALONG M35, PASSING AMATSHE AMHLOPHE RESERVE, NKONKA RESERVE, NSIMBINI POLICE STATION, TURN LEFT GOLOKODO HIGHWAY, PASS GOLOKODO SCHOOL TURN LEFT INTO ENHLE HIGH SCHOOL TURN ABOUND AT ANGLICAN CHURCH. RETURN TO ISIPINGO RANK ON THE SAME BOUTE				

		transport Department: Transport Province of KwaZulu-Natal		GAZETTE LGKZNG18-2020-DEC REGION: ALL
1)	Application Num	nber: APP0126496	2)	Gazette Number: LGKZNG18-2020-DEC
-,	Applicant: SA G ID NO. 86121854 Association: FO		4)	Applicant Address: 40620 MPHUSHENI AREA UMBUMBULU 4105
	Existing Licence ID NO. NOT APP	e Holder: NOT APPLICABLE LICABLE	6)	Existing Licence Holder Address: NOT APPLICABLE
7)	Type of applicat	ion: NEW OPERATING LICENCE	8)	Operating Licence Number: LGKZN1103001085
9)	Vehicle Type: M	INIBUS	10)	1 X 15 (SEATED) + 0 (STANDING)
11)	Region: NINGIZI	MU 1	-	
12.1	 2206PT2209WC00051018 - FOLWENI TO ISIPINGO FROM ISIPINGO RANK ON JADWAT STREET, RIGHT OLD MAIN ROAD, TURN RIGHT TO M35, PROCEED TOWARDS MALUKAZI TOWNSHIP. AFTER PASSING MBHOKODWENI BRIDGE, DROPPING AND PICKING OF PASSENGERS GOING TO FOLWENI, PASSING EMATSHENI AMHLOPHE, NSIMBINI, POLICE STATION, NKONKA RESERVE, DODOZA RESERVE, FOLWENI GARAGE, FOLWENI POLICE STATION, TURN LEFT NDABEZITHA ROAD, INTO FOLWENI TAXI RANK AND RETURN BACK ON THE SAME ROUTE. 			
12.2	2206PT2202JB00	051019 - 2. FOLWENI TO JACOBS.		
	FROM FOLWENI TAXI RANK ON NDABEZITHA ROAD, PROCEED ALONG NDABEZITHA ROAD, TURN RIGHT M35, TURN LEFT TO OLD MAIN ROAD, INTO JEFFELS ROAD, INTO WILCOX ROAD, PASS TRADE CENTRE, TURN RIGHT TO PROSPECTON ROAD, TURN LEFT INTO N2, PASS DURBAN INTERNATIONAL AIRPORT, LEFT INTO INKOSI ALBERT LUTHULI HIGHWAY, TURN OFF MEREWENT, RIGHT DURANTA ROAD, TURN LEFT LANSDOWNE ROAD, RIGHT LERWICK ROAD, LEFT CHAMBERLAIN ROAD, LEFT BLUFF ROAD, TURN RIGHT BLAFOUR ROAD, PROCEED STRAIGHT THEN TURN LEFT INTO TEAKWOOD ROAD, INTO JACOBS ROAD, TURN AROUND AT THE M4 INTERCHANGE, BACK ALONG BALFOUR ROAD, RIGHT INTO QUALITY STREET, LEFT M4 / INKOSI ALBERT LUTHULI HIGHWAY, LEFT N2, RIGHT PROSPECTON ROAD, LEFT OLD MAIN ROAD, RIGHT TO JADWAT STREET, INTO ISIPINGO TAXI RANK.			
12.3	2206PT2206MF0	0051020 - 3. FOLWENI TO PROSPECTON.		
	ROAD, TURN RIC	OVED TAXI RANK IN FOLWENI, PROCEED ALONG NDABEZITH GHT JEFFELS ROAD, INTO JOYNER ROAD, PASS TOYOTA CC D MAIN ROAD, RIGHT JADWAT STREET, TO AN APPROVED R.	MPANY	D, TURN RIGHT M35, PROCEED ALONG M35, LEFT INTO OLD MAIN , TURN LEFT TO THE AVENUE EAST, TURN RIGHT PROSPECTON ISIPINGO.
12.4	2206PT2209WC0	0051021 - 4. FOLWENI TO WINKELSPRUIT.		
	ROAD, TURN RIC AMANZIMTOTI, V	GHT INTO KINGSWAY, OVER MBHOKODWENI BRIDGE, PASS	ATHLÓI _SPRUI	LEFT OLD MAIN ROAD, TURN RIGHT JEFFELS ROAD, INTO JOYNER NE PARK, KINGSWAY HOSPITAL, PROCEED ALONG R102, PASS I TESTING CENTRE, ALONG R102, BECOMING KINGSWAY, INTO
12.5	2206PT2209WC0	0051022 - 5. GOLOKODO RESERVE TO ISIPINGO		
	M35, PASSING A	TAXI RANK ON JADWAT STREET, TURN RIGHT OLD MAIN RC MATSHE AMHLOPHE RESERVE, NKONKA RESERVE, NSIMBII LEFT INTO ENHLE HIGH SCHOOL, TURN AROUND AT ANGLIC	NI POLI	RN RIGHT M35, PASSING MALUKAZI TOWNSHIP, PROCEED ALONG CE STATION, TURN LEFT GOLOKODO HIGHWAY, PASS GOLOKODO JRCH, RETURN TO ISIPINGO RANK ON THE SAME ROUTE.
12.6	2206PT21004R00	0051023 - FOLWENI TO DURBAN		
	STARTING POINT ON D994, PASSING DEPARTMENT OF AGRICULTURE, NJAPHA STORE, ZAMAKAHLE STORE, CHARLES SABLEO HIGH SCHOOL, NATHANIEN HP SCHOOL, TURN RIGHT R603, LEFT M35, LEFT OLD MAIN ROAD, INTO JEFFELS ROAD, INTO WILCOX ROAD, PASS TRADE CENTRE, RIGHT R102/PROSPECTO ROAD, LEFT N2, LEFT INTO M4, LEFT MOORE ROAD, RIGHT WARWICK AVENUE, INTO UNIVERSITY AVENUE AND PROCEED TO THE UNIVERSITY CAR PARK RANK.			
	RETURN TRIP.			
	PARK STREET, I	TY AVENUE, TURN RIGHT LANCERS ROAD, LEFT WILLS ROA NTO M4 / INKOSI ALBERT LUTHULI HIGHWAY, LEFT N2, PASS OAD, INTO JEFFELS ROAD, RIGHT M35, PASSING MALUKAZI K LEFT NDABEZITHA ROAD AND RANK AT FOLWENI TAXI RANK	DURB/	T SYRINGA ROAD, LEFT BEREA ROAD, INTO WEST STREET, RIGHT IN INTERNATIONAL AIRPORT, TURN RIGHT PROSPECTON ROAD, HIP, AFTER MBHOKODWENI BRIDGE, PICK AND DROP OFF

		transport		GAZETTE	
2		Department:		LGKZNG18-2020-DEC	
4		Transport Province of KwaZulu-Natal		REGION: ALL	
1)	Application Nur	nber: APP0126502	2)	Gazette Number: LGKZNG18-2020-DEC	
3)	Applicant: FR SHEZI ID NO. 6008275466081 Association: UMGABABA SUBURB TAXI OWNERS ASSOCIATION		4)	Applicant Address: P O BOX 988 UMKOMAAS KWA-ZULU NATAL 4170	
5)	Existing Licenc ID NO. NOT APP	e Holder: NOT APPLICABLE PLICABLE	6)	Existing Licence Holder Address: NOT APPLICABLE	
7)	Type of application	tion: NEW OPERATING LICENCE	8)	Operating Licence Number: NOTAVAILABLE	
9)	Vehicle Type: N	IINIBUS	10)	1 X 13 (SEATED) + 0 (STANDING)	
11)	Region: NINGIZ	MU 1			
12.1	FROM UMGABA	0054809 - CHARTER SERVICE BA TAXI RANK TO POINT WITHIN THE PROVINCE OF KZN OF OR SETTING DOWN OF PASSENGERS EN ROUTES.	NLY.		
12.2	2206LS2206QO0	00190582 - UMGABABA TO GALLERIA.			
	R102/KINGSWA	Y ROAD PROCEED TURN LEFT TO ROAD R141 MOSS KOLNI		ON R102 NORTHBOUND TO TURN LEFT P578 PICK AND DROP RN RIGHT TO GALERIA TAXI RANK AND RETURN.	
12.3	3 2209WC2206LS00054807 - ILFRACOMBE TO DURBAN ILFRACOMBE STATION ON R102 PICK AND DROP, TURN RIGHT A83312 PICK AND DROP, TURN AROUND ON A8331 PICK AND DROP, TURN LEFT R102, PROCEED NORTHBOUND PICK AND DROP, EITHER TURN LEFT ON P97 OR TURN LEFT ON D1062 PICK AND DROP, TURN RIGHT P197 PICK AND DROP, TURN LEFT P28 PICK AND DROP, TURN AROUND AT AFRICA CHURCH PICK AND DROP, TURN LEFT P197 PICK AND DROP, TURN RIGHT P578 PICK AND DROP, TURN RIGHT R102, TURN AROUND AT AFRICA CHURCH PICK AND DROP, TURN LEFT P197 PICK AND DROP, TURN RIGHT P578 PICK AND DROP, TURN RIGHT R102, TURN AROUND AT UMGABABA STATION PICK AND DROP, TURN LEFT P578 PICK AND DROP PROCEED R102 NORTHBOUND PICK AND DROP, TURN LEFT P578 PICK AND DROP, TURN RIGHT N2, TURN LEFT ADAMS ROAD, TURN RIGHT R102/ KINGSWAY ROAD AND PICK AND DROP, BECOMING PROSPECTON ROAD, TURN LEFT OLD MAIN ROAD, TURN RIGHT ALEXANDRA AVENUE, TURN AROUND AT THE ISIPINGO TAXI RANK ON ALEXANDRA AVENUE, TURN LEFT OLD MAIN ROAD, TURN AROUND AT THE ISIPINGO TAXI RANK ON ALEXANDRA AVENUE, TURN LEFT OLD MAIN ROAD, TURN RIGHT R102, TURN LEFT ON 2, TURN LEFT M4/ ALBERT LUTHULI HIGHWAY, TURN LEFT MOORE ROAD, TURN RIGHT WARWICK AVENUE OFF LOADING, TURN RIGHT WEST STREET, RIGHT INTO BROAD STREET, RIGHT INTO SMITH STREET, TURN RIGHT INTO RUSSELL STREET, TURN LEFT ALEXANDRA ASTREET, LEFT M4 AND RETURN ON THE SAME ROUTE AS THE FORWARD TRIP.				
12.4	2209WC2209WC	00054805 - ISIPINGO TO UMKOMAAS			
	FROM ISIPINGO 'C' RANK ALEXANDER AVENUE, TURN LEFT THOMAS LANE, TURN RIGHT CHURCH LANE, TURN LEFT OLD MAIN ROAD, TURN RIGHT TO PROSPECTON ROAD, ON PROSPECTON EITHER TURN RIGHT N2, LEFT ADAMS ROAD, RIGHT KINGSWAY ROAD, OR PROCEED ALONG PROSPECTON ROAD BECOMING KINGSWAY ROAD/ R102, PICK AND DROP AT AMAZIMTOTI RAILWAY STATION, PROCEED ALONG R102 AND DROP AT WINKELSPRUIT, LEFT INTO UMGABABA RAILWAY STATION, PICK AND DROP, RETURN BACK TO R102, PROCEED ALONG R102, PROCEED ALONG R102 SOUTHBOUND, TURN RIGHT P578 PICK AND DROP. TURN LEFT P197 PICK AND DROP, TURN RIGHT P728, PICK AND DROP ON P197 EITHER TURN LEFT ON D1062 OR TURN RIGHT P578 PICK AND DROP. AT WIN LEFT P197 PICK AND DROP, TURN RIGHT P728, PICK AND DROP ON P197 EITHER TURN LEFT ON D1062 OR TURN RIGHT P578 PICK AND DROP ALONG BOTH ROADS AND TURN RIGHT R102, PROCEED ALONG R102 PASS IIFRACOMBE RAILWAY STATION PICK AND DROP, TURN RIGHT A83307, TURN LEFT A83307, TURN RIGHT R102, PROCEED ALONG A3272, TURN RIGHT R102, TURN LEFT MOODIE STREET, TURN LEFT BARROW STREET, TURN RIGHT HARVEY STREET, TURN RIGHT BISSET STREET, TURN PATTERSON STREET AND RANK OUTSIDE BRIAN SUPERMARKET AND RETURN BACK ON SAME ROUTE.				
12.5	2209WC2209WC	200054806 - UMGABABA TO ISIPINGO.			
	AND DROP, TUP ALEXANDRA AV	IK AT UMGABABA RAILWAY STATION, TURN RIGHT R102, PF RN RIGHT N2, TURN LEFT ADAMS ROAD, TURN RIGHT R102 ENUE TO ISIPINGO C RANK AND RETURN BACK ON THE SA	/ KINGSV		
	OR.				
	KINGSBURGH C AND DROP, PAS	ENTRE PICK AND DROP, PROCEED ON R102 NORTHBOUND), PASS V SPECTO	FURN RIGHT ARAUCARIA ROAD PICK AND DROP, TURN AROUND AT WARNER BEACH PICK AND DROP, PASS DOONSIDE STATION PICK N ROAD PICK AND DROP, TURN LEFT OLD MAIN ROAD, TURN RIGHT	

		transport		GAZETTE	
2		Department:			
		Transport		REGION: ALL	
	MANSURANE SUME	Province of KwaZulu-Natal		REGION: ALL	
1)	Application Nur	nber: APP0126504	2)	Gazette Number: LGKZNG18-2020-DEC	
3)	Applicant: RS M ID NO. 65103155		4)	Applicant Address: 36 HARRISON-DRIVE	
	Association: BE	REA LONG DISTANCE T.O.A		GLEN-HILLS	
5)	Existing Licenc ID NO. NOT APF	e Holder: NOT APPLICABLE PLICABLE	6)	4051 Existing Licence Holder Address: NOT APPLICABLE	
7)	Type of application	tion: NEW OPERATING LICENCE	8)	Operating Licence Number: NOTAVAILABLE	
9)	Vehicle Type: N		10)	1 X 15 (SEATED) + 0 (STANDING)	
11)	Region: DURBA				
12.1	FROM APPROVI SMITH STREET,		N2, JOIN R56, TUR	INTO WEST STREET, RIGHT INTO BROAD STREET, RIGHT INTO N RIGHT TO WIMPY AND JOIN N2, PASSING MT. AYLIFF, MT. NDON.	
	NO PICKING UP	OF PASSENGERS ALONG THE WAY			
		/IMPY, JOIN R56 AND INTO N2 JOINING SOUTHERN		H, IDUTYWA INTO MTATA, INTO MT. FRERE, INTO AYLIFF AND JOIN ID PROCEED TO APPROVED TAXI RANK IN THEATRE LANE,	
12.2		0053288 - DURBAN TO MATATIELE			
	INBOUND: FROM APPROVED TAXI RANK IN BROOK STREET, LEFT INTO THEATRE LANE, RIGHT INTO WEST STREET, RIGHT INTO BROAD STREET, RIGHT INTO VICTORIA EMBANKMENT, LEFT M4, LEFT INTO N2 AGAIN JOINING R56, RIGHT TO WIMPY, PROCEED TO KOKSTAD (HOPE STREET), LEFT INTO MATATIELE TAXI RANK.				
	NO PICKING OF	PASSENGERS ALONG THE WAY			
		ED TAXI RANK IN MATATIELE, PROCEED TO KOKST EWAY (M4) AND PROCEED TO APPROVED TAXI RA		T), PROCEED TOWARDS WIMPY, JOIN R56 AND INTO N2 JOINING ANE, DIRECT AND RETURN.	
12.3	2206LS22024E1	0053285 - DURBAN TO KOKSTAD			
				T STREET, RIGHT INTO BROAD STREET, RIGHT INTO SMITH 'O HOPE STREET, TURN RIGHT INTO DOWER STREET, KOKSTAD	
	NO PICKING OF	PASSENGERS ALONG THE WAY			
		ED TAXI RANK IN KOKSTAD, INTO DOWER STREET, TAXI RANK AT BROOK STREET (THEATRE LANE), D		ET (R56), JOIN N2, INTO SOUTHERN FREEWAY (M4) AND PROCEED	
12.4	2206LS2206LS0	0053291 - DURBAN TO MOUNT FRERE			
	INBOUND: FROM APPROVI STREET, LEFT I	ED TAXI RANK IN BROOK STREET (THEATRE LANE) NTO M4 / SOUTHERN FREEWAY, LEFT INTO N2, JOI), RIGHT INTO WES IN R56, TURN RIGH	T STREET, RIGHT INTO BROAD STREET, RIGHT INTO SMITH IT TO WIMPY AND JOIN N2, PROCEED TO MOUNT FRERE.	
		ED TAXI RANK IN MOUNT FRERE, JOIN N2 TOWARD PPROVED TAXI RANK IN BROOK STREET (THEATRI		6 AND INTO N2, JOINING SOUTHERN FREEWAY (M4) AND ND RETURN.	
12.5		0053292 - DURBAN TO MOUNT AYLIFF			
	STREET, LEFT I			T STREET, RIGHT INTO BROAD STREET, RIGHT INTO SMITH IT TO WIMPY AND BACK TO JOIN N2, PROCEED TO MOUNT AYLIFF.	
		ED TAXI RANK IN MOUNT AYLIFF, JOIN N2 TOWARD PPROVED TAXI RANK IN BROOK STREET (THEATRI		6 AND INTO N2, JOINING SOUTHERN FREEWAY (M4) AND ND RETURN	
12.6	2206LS2206LS0	0053294 - DURBAN TO MOUNT FLETCHER.			
				INTO WEST STREET, LEFT INTO RUSSELL STREET, LEFT JOIN N3 NGHT TO WIMPY INTO KOKSTAD, CEDARVILLE MATATIELE INTO	
	NO PICKING UP	OF PASSENGERS ALONG THE WAY			
				NTO CEDARVILLE, INTO UMZIMKULU, INTO IXOPO TOWARDS DS APPROVED TAXI RANK IN THEATRE LANE, DIRECT AND	

		transport	GAZETTE
235		Department:	
1		Transport	LGKZNG18-2020-DEC
	ANNUAL SALAN	Province of KwaZulu-Natal	REGION: ALL
12.7	2206LS2206LS0	0053297 - DURBAN TO KING WILLIAMSTOWN	
	SMITH STREET,	, LEFT INTO M4 / SOUTHERN FREEWAY, LEF	D THEATRE LANE, RIGHT INTO WEST STREET, RIGHT INTO BROAD STREET, RIGHT INTO I INTO N2, TURN RIGHT TO WIMPY, INTO N2, PROCEED TO MT. AYLIFF, MT. FRERE, QUMBU, TURN RIGHT TO KOMGA, INTO KING WILLIAMSTOWN.
	NO PICKING OF	PASSENGERS ALONG THE WAY	
		2, TOWARDS WIMPY, JOIN R56 AND INTO N2) KOMGA, INTO BUTTERWORTH, IDUTYWA, PROCEED TO MT. FRERE, AND INTO MT. JOINING SOUTHERN FREEWAY (M4) AND PROCEED TO APPROVED TAXI RANK IN THEATRE
12.8	2206LS2206LS0	0053313 - DURBAN TO TSOLO.	
			STREET, SMITH STREET TURN RIGHT , JOIN SOUTH COAST N2, STRAIGHT TO PORT PASS MOUNT ALYIFF, MOUNT FRERE, QUMBU AND ENTER TSOLO AND RETURN (DROP
12.9	2206LS32001H1	0053301 - DURBAN TO PORT ELIZABETH	
	SMITH STREET,	LEFT INTO M4 / SOUTHERN FREEWAY, LEF	D THEATRE LANE, RIGHT INTO WEST STREET, RIGHT INTO BROAD STREET, RIGHT INTO I INTO N2, TURN LEFT JOIN R56, TURN RIGHT TO WIMPY AND JOIN N2, PROCEED TO MT. A, IDUTYWA, BUTTERWORTH, EAST LONDON INTO PORT ELIZABETH
		OWARDS WIMPY, JOIN R56 AND INTO N2 JO	ST LONDON, INTO BUTTERWORTH, IDUTYWA, PROCEED TO MT. FRERE, INTO MT. AYLIFF NING SOUTHERN FREEWAY (M4) AND PROCEED TO APPROVED TAXI RANK IN THEATRE
12.10	2206LS3202OR1	0053296 - DURBAN TO BUTTERWORTH	
	STREET, LEFT I		LANE), RIGHT INTO WEST STREET, RIGHT INTO BROAD STREET, RIGHT INTO SMITH N2, JOIN R56, TURN RIGHT TO WIMPY, JOIN N2, PASSING MT. AYLIFF, MR. FRERE, QUMBU,
	NO PICKING OF	PASSENGERS ALONG THE WAY	
			JTYWA, INTO MT. FRERE, INTO MT. AYLIFF, JOIN N2, TOWARDS WIMPY, JOIN R56 AND INTO APPROVED TAXI RANK IN BROOK STREET (THEATRE LANE), DIRECT AND RETURN.
12.11	2206LS3202US1	0053283 - DURBAN TO UMTATA	
	STREET, LEFT I		LANE), RIGHT INTO WEST STREET, RIGHT INTO BROAD STREET, RIGHT INTO SMITH FT INTO N2, JOIN R56, TURN RIGHT TO WIMPY AND JOIN N2, PASSING MOUNT AYLIFF, DAD UMTATA.
	NO PICKING OF	PASSENGERS ALONG THE WAY	
		ED TAXI RANK IN UMTATA, JOIN N2 INTO PO PPROVED TAXI RANK AT BROOK STREET (T	RT SHEPSTONE AND JOIN N2 INTO DURBAN JOINING SOUTHERN FREEWAY (M4) AND HEATRE LANE), DIRECT AND RETURN.
12.12	2206LS32030P1	0053305 - DURBAN TO QUMBU	
			STREET, SMITH STREET, TURN RIGHT JOIN SOUTH COAST N2, STRAIGHT TO PORT MOUNT AYLIFF, MOUNT FRERE AND ENTER QUMBU TAXI RANK AND RETURN (DROP OFF
12.13	2206LS7201BZ1	0053303 - DURBAN TO BLOEMFONTEIN	
	STREET, LEFT I	NTO M4 / SOUTHERN FREEWAY, LEFT INTO	LANE), RIGHT INTO WEST STREET, RIGHT INTO BROAD STREET, RIGHT INTO SMITH N2, JOIN R56, TURN RIGHT TO WIMPY, JOIN N2, PASSING MT. AYLIFF, MT. FRERE, QUMBU, IMUABA, JOIN N6, QUEENSTOWN INTO BLOEMFONTEIN
	AYLIFF AND JOI		ENSTOWN, JOIN N6, THEN JOIN R61, INTO MTATA, INTO MT. FRERE, PROCEED TO MT. N2 JOINING SOUTHERN FREEWAY (M4) AND PROCEED TO APPROVED TAXI RANK IN

		transport			GAZETTE
2		Department:			
		Transport			
	ANASSIMUE SAUL	Province of KwaZulu-N	Natal		REGION: ALL
1)	Application Nur	nber: APP0126505	2)		Gazette Number: LGKZNG18-2020-DEC
3)	Applicant: RS M ID NO. 6510315		4)		Applicant Address: 36 HARRISON-DRIVE
	Association: BE	REA LONG DISTANCE T.O.A			GLEN-HILLS
_	Fortation Linear				
5)	ID NO. NOT APP	e Holder: NOT APPLICABLE PLICABLE	6)		Existing Licence Holder Address: NOT APPLICABLE
7)		tion: NEW OPERATING LICEN	-,		Operating Licence Number: NOTAVAILABLE
9) 11)	Vehicle Type: N Region: DURBA		10)		1 X 15 (SEATED) + 0 (STANDING)
12.1	21004R320AEU1	0053299 - DURBAN TO EAST LON			
	SMITH STREET,		EWAY, LEFT INTO N2, JOIN R56, 7	TUR	INTO WEST STREET, RIGHT INTO BROAD STREET, RIGHT INTO IN RIGHT TO WIMPY AND JOIN N2, PASSING MT. AYLIFF, MT. ONDON.
	NO PICKING UP	OF PASSENGERS ALONG THE W	ΙAΥ		
		/IMPY, JOIN R56 AND INTO N2 JO			H, IDUTYWA INTO MTATA, INTO MT. FRERE, INTO AYLIFF AND JOIN ND PROCEED TO APPROVED TAXI RANK IN THEATRE LANE,
12.2	2206LS22019O1	0053288 - DURBAN TO MATATIEL	E		
		NKMENT, LEFT M4, LEFT INTO N			INTO WEST STREET, RIGHT INTO BROAD STREET, RIGHT INTO MPY, PROCEED TO KOKSTAD (HOPE STREET), LEFT INTO
	NO PICKING OF	PASSENGERS ALONG THE WAY			
		ED TAXI RANK IN MATATIELE, PRI EEWAY (M4) AND PROCEED TO A			T), PROCEED TOWARDS WIMPY, JOIN R56 AND INTO N2 JOINING ANE, DIRECT AND RETURN.
12.3	2206LS22024E1	0053285 - DURBAN TO KOKSTAD			
					ST STREET, RIGHT INTO BROAD STREET, RIGHT INTO SMITH TO HOPE STREET, TURN RIGHT INTO DOWER STREET, KOKSTAD
	NO PICKING OF	PASSENGERS ALONG THE WAY			
		ED TAXI RANK IN KOKSTAD, INTO TAXI RANK AT BROOK STREET (T			ET (R56), JOIN N2, INTO SOUTHERN FREEWAY (M4) AND PROCEED RN.
12.4	2206LS2206LS0	0053291 - DURBAN TO MOUNT FR	RERE		
					ST STREET, RIGHT INTO BROAD STREET, RIGHT INTO SMITH IT TO WIMPY AND JOIN N2, PROCEED TO MOUNT FRERE.
		ED TAXI RANK IN MOUNT FRERE, PPROVED TAXI RANK IN BROOK			6 AND INTO N2, JOINING SOUTHERN FREEWAY (M4) AND ND RETURN.
12.5	2206LS2206LS0	0053292 - DURBAN TO MOUNT AY	′LIFF		
	STREET, LEFT I		LEFT INTO N2, JOIN R56, TURN R		ST STREET, RIGHT INTO BROAD STREET, RIGHT INTO SMITH IT TO WIMPY AND BACK TO JOIN N2, PROCEED TO MOUNT AYLIFF.
		ED TAXI RANK IN MOUNT AYLIFF, PPROVED TAXI RANK IN BROOK			56 AND INTO N2, JOINING SOUTHERN FREEWAY (M4) AND IND RETURN
12.6	2206LS2206LS0	0053294 - DURBAN TO MOUNT FL	ETCHER.		
					TINTO WEST STREET, LEFT INTO RUSSELL STREET, LEFT JOIN N3 RIGHT TO WIMPY INTO KOKSTAD, CEDARVILLE MATATIELE INTO
	NO PICKING UP	OF PASSENGERS ALONG THE W	IAY		
		OUTBOUND: FROM APPROVED TAXI RANK IN MOUNT FLETCHER, INTO MATATIELE, INTO CEDARVILLE, INTO UMZIMKULU, INTO IXOPO TOWARDS RICHMOND, JOIN R56 AND INTO N3, INTO RUSSELL STREET AND PROCEED TOWARDS APPROVED TAXI RANK IN THEATRE LANE, DIRECT AND RETURN.			

		transport	C A ZETTE
235		Department:	GAZETTE
1		Transport	LGKZNG18-2020-DEC
	STATISTICAL SALIE	Province of KwaZulu-Natal	REGION: ALL
12.7	2206LS2206LS00	0053297 - DURBAN TO KING WILLIAMSTOWN	
	SMITH STREET,	LEFT INTO M4 / SOUTHERN FREEWAY, LEFT	THEATRE LANE, RIGHT INTO WEST STREET, RIGHT INTO BROAD STREET, RIGHT INTO NTO N2, TURN RIGHT TO WIMPY, INTO N2, PROCEED TO MT. AYLIFF, MT. FRERE, QUMBU, URN RIGHT TO KOMGA, INTO KING WILLIAMSTOWN.
	NO PICKING OF	PASSENGERS ALONG THE WAY	
		, TOWARDS WIMPY, JOIN R56 AND INTO N2 J	KOMGA, INTO BUTTERWORTH, IDUTYWA, PROCEED TO MT. FRERE, AND INTO MT. DINING SOUTHERN FREEWAY (M4) AND PROCEED TO APPROVED TAXI RANK IN THEATRE
12.8	2206LS2206LS00	0053313 - DURBAN TO TSOLO.	
	FROM BEREA R SHEPSTONE FR OFF ONLY).	ANK, JOIN WEST STREET TURN TO BROAD S EEWAY, JOIN KOKSTAD ROAD, TURN LEFT P	REET, SMITH STREET TURN RIGHT , JOIN SOUTH COAST N2, STRAIGHT TO PORT ASS MOUNT ALYIFF, MOUNT FRERE, QUMBU AND ENTER TSOLO AND RETURN (DROP
12.9	2206LS32001H1	0053301 - DURBAN TO PORT ELIZABETH	
	SMITH STREET,	LEFT INTO M4 / SOUTHERN FREEWAY, LEFT	THEATRE LANE, RIGHT INTO WEST STREET, RIGHT INTO BROAD STREET, RIGHT INTO NTO N2, TURN LEFT JOIN R56, TURN RIGHT TO WIMPY AND JOIN N2, PROCEED TO MT. IDUTYWA, BUTTERWORTH, EAST LONDON INTO PORT ELIZABETH
		OWARDS WIMPY, JOIN R56 AND INTO N2 JOIN	T LONDON, INTO BUTTERWORTH, IDUTYWA, PROCEED TO MT. FRERE, INTO MT. AYLIFF ING SOUTHERN FREEWAY (M4) AND PROCEED TO APPROVED TAXI RANK IN THEATRE
12.10	2206LS3202OR1	0053296 - DURBAN TO BUTTERWORTH	
	STREET, LEFT II		ANE), RIGHT INTO WEST STREET, RIGHT INTO BROAD STREET, RIGHT INTO SMITH 2, JOIN R56, TURN RIGHT TO WIMPY, JOIN N2, PASSING MT. AYLIFF, MR. FRERE, QUMBU,
	NO PICKING OF	PASSENGERS ALONG THE WAY	
			YWA, INTO MT. FRERE, INTO MT. AYLIFF, JOIN N2, TOWARDS WIMPY, JOIN R56 AND INTO PROVED TAXI RANK IN BROOK STREET (THEATRE LANE), DIRECT AND RETURN.
12.11	2206LS3202US1	0053283 - DURBAN TO UMTATA	
	STREET, LEFT II		ANE), RIGHT INTO WEST STREET, RIGHT INTO BROAD STREET, RIGHT INTO SMITH INTO N2, JOIN R56, TURN RIGHT TO WIMPY AND JOIN N2, PASSING MOUNT AYLIFF, ND UMTATA.
	NO PICKING OF	PASSENGERS ALONG THE WAY	
		ED TAXI RANK IN UMTATA, JOIN N2 INTO POR PPROVED TAXI RANK AT BROOK STREET (TH	SHEPSTONE AND JOIN N2 INTO DURBAN JOINING SOUTHERN FREEWAY (M4) AND EATRE LANE), DIRECT AND RETURN.
12.12	2206LS32030P10	0053305 - DURBAN TO QUMBU	
			TREET, SMITH STREET, TURN RIGHT JOIN SOUTH COAST N2, STRAIGHT TO PORT DUNT AYLIFF, MOUNT FRERE AND ENTER QUMBU TAXI RANK AND RETURN (DROP OFF
12.13	2206LS7201BZ1	0053303 - DURBAN TO BLOEMFONTEIN	
	STREET, LEFT I	NTO M4 / SOUTHERN FREEWAY, LEFT INTO N	ANE), RIGHT INTO WEST STREET, RIGHT INTO BROAD STREET, RIGHT INTO SMITH 2, JOIN R56, TURN RIGHT TO WIMPY, JOIN N2, PASSING MT. AYLIFF, MT. FRERE, QUMBU, IUABA, JOIN N6, QUEENSTOWN INTO BLOEMFONTEIN
	AYLIFF AND JOI		NSTOWN, JOIN N6, THEN JOIN R61, INTO MTATA, INTO MT. FRERE, PROCEED TO MT. N2 JOINING SOUTHERN FREEWAY (M4) AND PROCEED TO APPROVED TAXI RANK IN

		transport Department: Transport Province of KwaZulu-Natal		GAZETTE LGKZNG18-2020-DEC REGION: ALL
1)	Application Nun	nber: APP0126223	2)	Gazette Number: LGKZNG18-2020-DEC
3)	Applicant: S PE ID NO. 64030352 Association: NC	05087	4)	Applicant Address: 100 ERICA AVENUE KHARWASTAN
				4092
5)	Existing Licence ID NO. NOT APP	• Holder: NOT APPLICABLE LICABLE	6)	Existing Licence Holder Address: NOT APPLICABLE
7)	Type of applicat	ion: NEW OPERATING LICENCE	8)	Operating Licence Number: NOTAVAILABLE
9)	Vehicle Type: O	THER	10)	1 X 0 (SEATED)
11)	Region: GREAT	ER NORTH		

		transport Department: Transport Province of KwaZulu-Natal		GAZETTE LGKZNG18-2020-DEC REGION: ALL		
1)	Application Nun	nber: APP0126507	2)	Gazette Number: LGKZNG18-2020-DEC		
3)	Applicant: BHEKAMASHAZI MPANDE NZUZA ID NO. 8705095784084 Association: KWAMAKHUTHA UTD TAXI OWNERS ASSOCIATION		4)	Applicant Address: 40821 UMPHUSHENI AREA UMBUMBULU		
5)	Existing Licence ID NO. 51032156	e Holder: BM NZUZA 612083	6)	4105 Existing Licence Holder Address: P O BOX 23536 ISIPINGO KWA-ZULU NATAL 4110		
7)	Type of applicat	tion: NORMAL TRANSFER	8)	Operating Licence Number: LGKZN1103000199		
9)	Vehicle Type: M	IINIBUS	10)	1 X 15 (SEATED) + 0 (STANDING)		
11)	Region: NINGIZ	MU 1	-			
12.1						
12.2	2209WC2206LS0	00148155 - FROM KWAMAKHUTHA TO DURBAN VIA ABOURTC	WN.			
	FROM A REGISTERED TAXI RANK IN KWAMAKHUTHA TURN RIGHT INTO M14N, PASS COASTAL COLLEGE ON THE LEFT, PASS KWAMAKHUTHA CLINICON THE RIGHT, PASS KWASHABALALA ON THE RIGHT, PASS KWAMAKHUTHA SERVICE STATION ON THE LEFT, TURN RIGHT INTO MASON ROADTURN LEFT TO JOIN M37 PASS SOUTHGATE INDUSTRIAL AREA, PROCEED TO CROSS THE FREEWAY OVER THE BRIDGE PASS MOSSKOLNIK (RAMP, TURN LEFT TO JOIN KINGSWAY ROAD, (PROCEED TO PASS KINGSWAY HOSPITAL) TURN LEFT IN TO OPPENHEIMER ROAD AND PROCEED STRAIGHT INTO THE TAXI RANK IN ABOURTOWN. FROM ABOURTOWN MALL TURN LEFT INTO ABOUR ROAD, TURN RIGHT INTO DICKENS ROAD, TUF LEFT INTO M4 FREEWAYNORTH BOUND, PROCEED AND TURN LEFT INTO JACOBS OFF RAMP (DROP ONLY) BACK TO FREEWAY, TURN LEFT INTO MOORE ROAD, RIGHT INTO WARWICK AVENUE, RIGHT INTO ALICE STREET, RIGHT INTO GREY STREET, RIGHT INTO SMITH STREET, RIGHT INTO RUSSEL STREET, LEFT INTO ALEXANDRA STREET, AND PROCEED TO THE TAXI RANK IN NO: 108 AND RETURN USING THE SAME APPROVED ROUTI			A SERVICE STATION ON THE LEFT, TURN RIGHT INTO MASON O CROSS THE FREEWAY OVER THE BRIDGE PASS MOSSKOLNIK ON PITAL) TURN LEFT IN TO OPPENHEIMER ROAD AND PROCEED LEFT INTO ABOUR ROAD, TURN RIGHT INTO DICKENS ROAD, TURN OFF RAMP (DROP ONLY) BACK TO FREEWAY, TURN LEFT INTO NITO GREY STREET, RIGHT INTO SMITH STREET, RIGHT INTO		
12.3	2209WC2209WC	:00148158 - FROM KWAMAKHUTHA TO ISIPINGO VIA ARBOUF	TOWN.			
	FROM AN APPROVED TAXI RANK IN KWAMAKHUTHA TURN RIGHT INTO M14N PASS COASTAL COLLEGE ON THE LEFT PASS KWAMAKHUTHA CLINIC ON THE RIGHT, PASS KWASHABALALA, TURN LEFT INTO SOMPUKANE ROAD, PASS KWAMAKHUTHA SERVICE STATION ON THE RIGHT, TURN RIGHT NEXT TO THE FULL GOSPEL CHURCH (KWAMAKHUTHA CEMETERY ON THE RIGHT), PROCEED STRAIGHT TILL PASSING ZUZUMOHELE HIGH SCHOOL ON THE LEFT JOIN M37, TURN RIGHT INTO PARKS BRIDGE INTO KYNOCHROAD, PASS SIYADUMA DEPOT ON THE RIGHT, TURN LEFT INTO DICKEN ROAD, TURN RIGHT INTO OPPENHEIMER, PASS EZIMBOKODWENI RAILWAY STATION, TURN RIGHT INTO ARBOUR ROAD, AND PROCEED TO TAXI RANK IN ARBOUR TOWN. FROM ARBOUR TOWN TAXI RANK CROSS ARBOUR ROAD TO JOIN OPPENHEIMER ROAD, PASS CHICKEN LICKEN ON THE RIGHT, PASS SHELL GARAGE (GRANTS), ON THE LEFT, CROSS OVER THE FREEWAY, TURN LEFT INTO KINGS WAY ROAD, PROCEED TO PROSPECTOON ROAD, PASS DEPT OF HOME AFFAIRS ON THE LEFT, PASS TRADE CENTRE ON THE LEFT, TURN INTO ISIPINGO OLD MAIN ROAD, TURN RIGHT TO PARDY ROAD INTO KWAMAKHUTHA TAXI RANK NO:610. AND RETURN USING THE SAME ROUTE. NO PICKING UP OF PASSENGERS BETWEEN PROSPECTON ROAD AND PARDY ROAD ON THE ROUTE TO ISIPINGO.APPROVED.					
12.4	2209WC2209WC	00148159 - ARBOURTOWN TO KWAMAKHUTHA.				
	PROCEED STRA			FACTORY PROCEED STRAIGHT, PASS WOODHOUSE USING M37 URN LEFT TO MAIN ROAD AND PROCEED TO KWA MAKHUTHA TAXI		
12.5	2209WC2206ME	00148160 - KWAMAKHUTHA TO ATHLONE PARK VIA ARBOUP	RTOWN.			
	FROM A REGISTERED TAXI RANK IN KWAMAKHUTHA TURN LEFT INTO M14S, TURN LEFT INTO M37E, PROCEED STRAIGHT PASS WOODHOUSE GARAGE, PASS THE SOUTH GATE INDUSTRIAL AREA ON THE RIGHT HAND SIDE, TURN LEFT TO CROSS OVER THE FREEWAY AND TURN LEFT INTO KINGSWAY ROAD, PASSKINGSWAY HOSPITAL ON THE LEFT. TURN LEFT INTO KING ROAD TURN LEFT INTO WARNER ROAD, TO ATHLONE PARK CENTRE IN RANK 66.FROM ATHLONE PARK CENTRE RANK 66, TURN LEFT INTO KING ROAD, TORN RIGHT INTO DICKING ROAD, CROSS OVER THE FREEWAY, TURN RIGHT INTO ABOUR ROAD AND PROCEED TO TAXI RANK IN ARBOUTOWN, TURN TO KWAMAKHUTHA USING THE SAME ROUTEAPPROVEDCONDITIONS:THE APPLICANTS ARE ALLOWED TO RANK/PARK VEHICLES ACCORDING TO THE NUMBER OF BAYS ALLOCATED BY ARBOURTOWN MALL.			JRN LEFT TO CROSS OVER THE FREEWAY AND TURN LEFT INTO ROAD TURN LEFT INTO WARNER ROAD, TO ATHLONE PARK XOUT ROAD, TURN RIGHT INTO DICKING ROAD, CROSS OVER THE UTOWN, TURN TO KWAMAKHUTHA USING THE SAME		
12.6	2206QO2209WC00050301 - MAKHUTHA TO ISIPINGO FROM WADE ROAD EZIMANGWENI TURN RIGHT TO ADAMS ROAD STRAIGHT TO WOODHOUSE SUPERMARKET THEN TURN RIGHT M35, PASSING KWAMAKHUTHA CEMETERY, KWAMBONWA, TIOXIDE, EKHLENGENI HOSPITAL, ORIENT PRIMARY SCHOOL IN LOTUS PARK STRAIGHT TO ISIPINGO PARDY ROAD TAXI RANK DIRECT AND RETURN.					
12.7	FROM KWAMAK M37 PROCEED	HUTHA TAXI RANK, MTHAMBO ROAD TO KWASHABALALA US TO MOSS KOLNICK ROAD TURN LEFT TO LAVENDER GATE D				

		transport Department: Transport Province of KwaZulu-Natal		GAZETTE LGKZNG18-2020-DEC REGION: ALL	
1)	Application Num	nber: APP0126508	2)	Gazette Number: LGKZNG18-2020-DEC	
- /	Applicant: BM N ID NO. 87050957 Association: FO		4)	Applicant Address: 40821 UMPHUSHENI AREA UMBUMBULU 4105	
	Existing Licence ID NO. NOT APP	• Holder: NOT APPLICABLE LICABLE	6)	Existing Licence Holder Address: NOT APPLICABLE	
7)	Type of applicat	ion: NEW OPERATING LICENCE	8)	Operating Licence Number: NOTAVAILABLE	
	Vehicle Type: M	INIBUS	10)	1 X 15 (SEATED) + 0 (STANDING)	
· ·	Region: NINGIZI			· · · · ·	
12.1	2206PT21004R00	0051023 - FOLWENI TO DURBAN			
	STARTING POINT ON D994, PASSING DEPARTMENT OF AGRICULTURE, NJAPHA STORE, ZAMAKAHLE STORE, CHARLES SABLEO HIGH SCHOOL, NATHANIEN HP SCHOOL, TURN RIGHT R603, LEFT M35, LEFT OLD MAIN ROAD, INTO JEFFELS ROAD, INTO WILCOX ROAD, PASS TRADE CENTRE, RIGHT R102/PROSPECTO ROAD, LEFT N2, LEFT INTO M4, LEFT MOORE ROAD, RIGHT WARWICK AVENUE, INTO UNIVERSITY AVENUE AND PROCEED TO THE UNIVERSITY CAR PARK RANK. RETURN TRIP.				
	FROM UNIVERSITY AVENUE, TURN RIGHT LANCERS ROAD, LEFT WILLS ROAD, LEFT SYRINGA ROAD, LEFT BEREA ROAD, INTO WEST STREET, RIGHT PARK STREET, INTO M4 / INKOSI ALBERT LUTHULI HIGHWAY, LEFT N2, PASS DURBAN INTERNATIONAL AIRPORT, TURN RIGHT PROSPECTON ROAD, LEFT WILCOX ROAD, INTO JEFFELS ROAD, RIGHT M35, PASSING MALUKAZI TOWNSHIP, AFTER MBHOKODWENI BRIDGE, PICK AND DROP OFF PASSENGERS, LEFT NDABEZITHA ROAD AND RANK AT FOLWENI TAXI RANK.				
12.2	2206PT2202JB00	051019 - 2. FOLWENI TO JACOBS.			
	FROM FOLWENI TAXI RANK ON NDABEZITHA ROAD, PROCEED ALONG NDABEZITHA ROAD, TURN RIGHT M35, TURN LEFT TO OLD MAIN ROAD, INTO JEFFELS ROAD, INTO WILCOX ROAD, PASS TRADE CENTRE, TURN RIGHT TO PROSPECTON ROAD, TURN LEFT INTO N2, PASS DURBAN INTERNATIONAL AIRPORT, LEFT INTO INKOSI ALBERT LUTHULI HIGHWAY, TURN OFF MEREWENT, RIGHT DURANTA ROAD, TURN LEFT LANSDOWNE ROAD, RIGHT LERWICK ROAD, LEFT CHAMBERLAIN ROAD, LEFT BLUFF ROAD, TURN RIGHT BLAFOUR ROAD, PROCEED STRAIGHT THEN TURN LEFT INTO TEAKWOOD ROAD, INTO JACOBS ROAD, TURN AROUND AT THE M4 INTERCHANGE, BACK ALONG BALFOUR ROAD, RIGHT INTO QUALITY STREET, LEFT M4 / INKOSI ALBERT LUTHULI HIGHWAY, LEFT N2, RIGHT PROSPECTON ROAD, LEFT OLD MAIN ROAD, RIGHT TO JADWAT STREET, INTO ISIPINGO TAXI RANK.				
12.3	2206PT2206MF0	0051020 - 3. FOLWENI TO PROSPECTON.			
	FROM AN APPROVED TAXI RANK IN FOLWENI, PROCEED ALONG NDABEZITHA ROAD, TURN RIGHT M35, PROCEED ALONG M35, LEFT INTO OLD MAIN ROAD, TURN RIGHT JEFFELS ROAD, INTO JOYNER ROAD, PASS TOYOTA COMPANY, TURN LEFT TO THE AVENUE EAST, TURN RIGHT PROSPECTON ROAD, LEFT OLD MAIN ROAD, RIGHT JADWAT STREET, TO AN APPROVED RANK AT ISIPINGO.				
12.4	2206PT2209WC00051018 - FOLWENI TO ISIPINGO FROM ISIPINGO RANK ON JADWAT STREET, RIGHT OLD MAIN ROAD, TURN RIGHT TO M35, PROCEED TOWARDS MALUKAZI TOWNSHIP. AFTER PASSING MBHOKODWENI BRIDGE, DROPPING AND PICKING OF PASSENGERS GOING TO FOLWENI, PASSING EMATSHENI AMHLOPHE, NSIMBINI, POLICE STATION, NKONKA RESERVE, DODOZA RESERVE, FOLWENI GARAGE, FOLWENI POLICE STATION, TURN LEFT NDABEZITHA ROAD, INTO FOLWENI TAXI RANK AND RETURN BACK ON THE SAME ROUTE.				
12.5	2206PT2209WC0	0051021 - 4. FOLWENI TO WINKELSPRUIT.			
	FROM FOLWENI TAXI RANK, PROCEED ALONG NDABEZITHA ROAD, RIGHT TO M35, LEFT OLD MAIN ROAD, TURN RIGHT JEFFELS ROAD, INTO JOYNER ROAD, TURN RIGHT INTO KINGSWAY, OVER MBHOKODWENI BRIDGE, PASS ATHLONE PARK, KINGSWAY HOSPITAL, PROCEED ALONG R102, PASS AMANZIMTOTI, WARNER BEACH, DOONSIDE, TURN AROUND AT THE WINKELSPRUIT TESTING CENTRE, ALONG R102, BECOMING KINGSWAY, INTO PROSPECTON ROAD, LEFT OLD MAIN ROAD, RIGHT JADWAT STREET INTO RANK.				
12.6	2206PT2209WC0	0051022 - 5. GOLOKODO RESERVE TO ISIPINGO			
	FROM ISIPINGO TAXI RANK ON JADWAT STREET, TURN RIGHT OLD MAIN ROAD, TURN RIGHT M35, PASSING MALUKAZI TOWNSHIP, PROCEED ALONG M35, PASSING AMATSHE AMHLOPHE RESERVE, NKONKA RESERVE, NSIMBINI POLICE STATION, TURN LEFT GOLOKODO HIGHWAY, PASS GOLOKODO SCHOOL, TURN LEFT INTO ENHLE HIGH SCHOOL TURN AROUND AT ANGLICAN CHURCH, RETURN TO ISIPINGO RANK ON THE SAME ROUTE.				

X		transport			
25		transport Department:		GAZETTE	
2		Transport		LGKZNG18-2020-DEC	
-	ANNEN SAUE	Province of KwaZulu-Natal		REGION: ALL	
1)	Application Nur	nber: APP0126509	2)	Gazette Number: LGKZNG18-2020-DEC	
3)	Applicant: PJ KI ID NO. 84101857 Association: FC		4)	Applicant Address: 40821 UMPHUSHENI AREA UMBUMBULU 4105	
5)	Existing Licence ID NO. NOT APP	e Holder: NOT APPLICABLE PLICABLE	6)	Existing Licence Holder Address: NOT APPLICABLE	
7)	Type of applicat	tion: NEW OPERATING LICENCE	8)	Operating Licence Number: NOTAVAILABLE	
9)	Vehicle Type: M	INIBUS	10)	1 X 15 (SEATED) + 0 (STANDING)	
11)	Region: NINGIZ	MU 1			
12.1	2206PT21004R0	0051023 - FOLWENI TO DURBAN			
	STARTING POINT ON D994, PASSING DEPARTMENT OF AGRICULTURE, NJAPHA STORE, ZAMAKAHLE STORE, CHARLES SABLEO HIGH SCHOOL, NATHANIEN HP SCHOOL, TURN RIGHT R603, LEFT M35, LEFT OLD MAIN ROAD, INTO JEFFELS ROAD, INTO WILCOX ROAD, PASS TRADE CENTRE, RIGHT R102/PROSPECTO ROAD, LEFT N2, LEFT INTO M4, LEFT MOORE ROAD, RIGHT WARWICK AVENUE, INTO UNIVERSITY AVENUE AND PROCEED TO THE UNIVERSITY CAR PARK RANK.				
	RETURN TRIP.				
	FROM UNIVERSITY AVENUE, TURN RIGHT LANCERS ROAD, LEFT WILLS ROAD, LEFT SYRINGA ROAD, LEFT BEREA ROAD, INTO WEST STREET, RIGHT PARK STREET, INTO M4 / INKOSI ALBERT LUTHULI HIGHWAY, LEFT N2, PASS DURBAN INTERNATIONAL AIRPORT, TURN RIGHT PROSPECTON ROAD, LEFT WILCOX ROAD, INTO JEFFLS ROAD, RIGHT M35, PASSING MALUKAZI TOWNSHIP, AFTER MBHOKODWENI BRIDGE, PICK AND DROP OFF PASSENGERS, LEFT NDABEZITHA ROAD AND RANK AT FOLWENI TAXI RANK.				
12.2	2206PT2202JB00	0051019 - 2. FOLWENI TO JACOBS.			
	FROM FOLWENI TAXI RANK ON NDABEZITHA ROAD, PROCEED ALONG NDABEZITHA ROAD, TURN RIGHT M35, TURN LEFT TO OLD MAIN ROAD, INTO JEFFELS ROAD, INTO WILCOX ROAD, PASS TRADE CENTRE, TURN RIGHT TO PROSPECTON ROAD, TURN LEFT INTO N2, PASS DURBAN INTERNATIONAL AIRPORT, LEFT INTO INKOSI ALBERT LUTHULI HIGHWAY, TURN OFF MEREWENT, RIGHT DURANTA ROAD, TURN LEFT LANSDOWNE ROAD, RIGHT LERWICK ROAD, LEFT CHAMBERLAIN ROAD, LEFT BLUPF ROAD, TURN RIGHT BLAFOUR ROAD, PROCEDO STRAIGHT THEN TURN LEFT INTO TEAKWOOD ROAD, INTO JACOBS ROAD, TURN AROUND AT THE M4 INTERCHANGE, BACK ALONG BALFOUR ROAD, RIGHT INTO QUALITY STREET, LEFT M4 / INKOSI ALBERT LUTHULI HIGHWAY, LEFT N2, RIGHT PROSPECTON ROAD, LEFT OLD MAIN ROAD, RIGHT TO JADWAT STREET, INTO ISIPINGO TAXI RANK.				
12.3	2206PT2206MF0	0051020 - 3. FOLWENI TO PROSPECTON.			
	ROAD, TURN RIG		OMPANY	D, TURN RIGHT M35, PROCEED ALONG M35, LEFT INTO OLD MAIN 7, TURN LEFT TO THE AVENUE EAST, TURN RIGHT PROSPECTON ISIPINGO.	
12.4	FROM ISIPINGO PASSING MBHO POLICE STATIO	KODWENI BRIDGE, DROPPING AND PICKING OF PASSENGE	RS GOI	TO M35, PROCEED TOWARDS MALUKAZI TOWNSHIP. AFTER NG TO FOLWENI, PASSING EMATSHENI AMHLOPHE, NSIMBINI, WENI POLICE STATION, TURN LEFT NDABEZITHA ROAD, INTO	
12.5	2206PT2209WC0	00051021 - 4. FOLWENI TO WINKELSPRUIT.			
	ROAD, TURN RIG AMANZIMTOTI, V	GHT INTO KINGSWAY, OVER MBHOKODWENI BRIDGE, PASS	S ATHLO	LEFT OLD MAIN ROAD, TURN RIGHT JEFFELS ROAD, INTO JOYNER NE PARK, KINGSWAY HOSPITAL, PROCEED ALONG R102, PASS T TESTING CENTRE, ALONG R102, BECOMING KINGSWAY, INTO	
12.6	2206PT2209WC0	00051022 - 5. GOLOKODO RESERVE TO ISIPINGO			
	M35, PASSING A		INI POLI	RN RIGHT M35, PASSING MALUKAZI TOWNSHIP, PROCEED ALONG CE STATION, TURN LEFT GOLOKODO HIGHWAY, PASS GOLOKODO URCH, RETURN TO ISIPINGO RANK ON THE SAME ROUTE.	

		transport Department: Transport Province of KwaZulu-Natal		GAZETTE LGKZNG18-2020-DEC REGION: ALL	
1)	Application Nun	nber: APP0126511	2)	Gazette Number: LGKZNG18-2020-DEC	
3)	Applicant: PJ KH ID NO. 84101857 Association: FC		4)	Applicant Address: 40160 MPHUSHENI AREA UMBUMBULU 4110	
5)	Existing Licence ID NO. NOT APP	e Holder: NOT APPLICABLE PLICABLE	6)	Existing Licence Holder Address: NOT APPLICABLE	
7)	Type of applicat	ion: NEW OPERATING LICENCE	8)	Operating Licence Number: NOTAVAILABLE	
9)	Vehicle Type: M	INIBUS	10)	1 X 15 (SEATED) + 0 (STANDING)	
11)	Region: NINGIZ	MU 1			
12.1	 2206PT21004R00051023 - FOLWENI TO DURBAN STARTING POINT ON D994, PASSING DEPARTMENT OF AGRICULTURE, NJAPHA STORE, ZAMAKAHLE STORE, CHARLES SABLEO HIGH SCHOOL, NATHANIEN HP SCHOOL, TURN RIGHT R603, LEFT M35, LEFT OLD MAIN ROAD, INTO JEFFELS ROAD, INTO WILCOX ROAD, PASS TRADE CENTRE, RIGHT R102/PROSPECTO ROAD, LEFT N2, LEFT INTO M4, LEFT MOORE ROAD, RIGHT WARWICK AVENUE, INTO UNIVERSITY AVENUE AND PROCEED TO THE UNIVERSITY CAR PARK RANK. RETURN TRIP. FROM UNIVERSITY AVENUE, TURN RIGHT LANCERS ROAD, LEFT WILLS ROAD, LEFT SYRINGA ROAD, LEFT BEREA ROAD, INTO WEST STREET, RIGHT PARK STREET, INTO M4 / INKOSI ALBERT LUTHULI HIGHWAY, LEFT N2, PASS DURBAN INTERNATIONAL AIRPORT, TURN RIGHT PROSPECTON ROAD, LEFT WILCOX ROAD, INTO JEFFELS ROAD, RIGHT M35, PASSING MALUKAZI TOWNSHIP, AFTER MBHOKODWENI BRIDGE, PICK AND DROP OFF PASSENGERS, LEFT NDABEZITHA ROAD AND RANK AT FOLWENI TAXI RANK. 				
12.2	2 2206PT2202JB00051019 - 2. FOLWENI TO JACOBS. FROM FOLWENI TAXI RANK ON NDABEZITHA ROAD, PROCEED ALONG NDABEZITHA ROAD, TURN RIGHT M35, TURN LEFT TO OLD MAIN ROAD, INTO JEFFELS ROAD, INTO WILCOX ROAD, PASS TRADE CENTRE, TURN RIGHT TO PROSPECTON ROAD, TURN LEFT INTO N2, PASS DURBAN INTERNATIONAL AIRPORT, LEFT INTO INKOSI ALBERT LUTHULI HIGHWAY, TURN OFF MEREWENT, RIGHT DURANTA ROAD, TURN LEFT LANSDOWNE ROAD, RIGHT LERWICK ROAD, LEFT CHAMBERLAIN ROAD, LEFT BLUFF ROAD, TURN RIGHT BLAFOUR ROAD, PROCEED STRAIGHT THEN TURN LEFT INTO TEAKWOOD ROAD, INTO JACOBS ROAD, TURN AROUND AT THE M4 INTERCHANGE, BACK ALONG BALFOUR ROAD, RIGHT INTO QUALITY STREET, LEFT M4 / INKOSI ALBERT LUTHULI HIGHWAY, LEFT N2, RIGHT PROSPECTON ROAD, LEFT OLD MAIN ROAD, RIGHT TO JADWAT STREET, INTO ISIPINGO TAXI RANK.				
12.3	2206PT2206MF00051020 - 3. FOLWENI TO PROSPECTON. FROM AN APPROVED TAXI RANK IN FOLWENI, PROCEED ALONG NDABEZITHA ROAD, TURN RIGHT M35, PROCEED ALONG M35, LEFT INTO OLD MAIN ROAD, TURN RIGHT JEFFELS ROAD, INTO JOYNER ROAD, PASS TOYOTA COMPANY, TURN LEFT TO THE AVENUE EAST, TURN RIGHT PROSPECTON ROAD. LEFT OLD MAIN ROAD. RIGHT JADWAT STREET. TO AN APPROVED RANK AT ISIPINGO.				
12.4	2206PT2209WC00051018 - FOLWENI TO ISIPINGO FROM ISIPINGO RANK ON JADWAT STREET, RIGHT OLD MAIN ROAD, TURN RIGHT TO M35, PROCEED TOWARDS MALUKAZI TOWNSHIP. AFTER PASSING MBHOKODWENI BRIDGE, DROPPING AND PICKING OF PASSENGERS GOING TO FOLWENI, PASSING EMATSHENI AMHLOPHE, NSIMBINI, POLICE STATION, NKONKA RESERVE, DODOZA RESERVE, FOLWENI GARAGE, FOLWENI POLICE STATION, TURN LEFT NDABEZITHA ROAD, INTO FOLWENI TAXI RANK AND RETURN BACK ON THE SAME ROUTE.				
12.5	5 2206PT2209WC00051021 - 4. FOLWENI TO WINKELSPRUIT. FROM FOLWENI TAXI RANK, PROCEED ALONG NDABEZITHA ROAD, RIGHT TO M35, LEFT OLD MAIN ROAD, TURN RIGHT JEFFELS ROAD, INTO JOYNER ROAD, TURN RIGHT INTO KINGSWAY, OVER MBHOKODWENI BRIDGE, PASS ATHLONE PARK, KINGSWAY HOSPITAL, PROCEED ALONG R102, PASS AMANZIMTOTI, WARNER BEACH, DOONSIDE, TURN AROUND AT THE WINKELSPRUIT TESTING CENTRE, ALONG R102, BECOMING KINGSWAY, INTO PROSPECTON ROAD, LEFT OLD MAIN ROAD, RIGHT JADWAT STREET INTO RANK.				
12.6		0051022 - 5. GOLOKODO RESERVE TO ISIPINGO			
	FROM ISIPINGO TAXI RANK ON JADWAT STREET, TURN RIGHT OLD MAIN ROAD, TURN RIGHT M35, PASSING MALUKAZI TOWNSHIP, PROCEED ALONG M35, PASSING AMATSHE AMHLOPHE RESERVE, NKONKA RESERVE, NSIMBINI POLICE STATION, TURN LEFT GOLOKODO HIGHWAY, PASS GOLOKODO SCHOOL, TURN LEFT INTO ENHLE HIGH SCHOOL, TURN AROUND AT ANGLICAN CHURCH, RETURN TO ISIPINGO RANK ON THE SAME ROUTE.				

		transport		GAZETTE
- 54		Department:		LGKZNG18-2020-DEC
4	SALAN SALAN	Transport Province of KwaZulu-Natal		REGION: ALL
1)	Application Nur	nber: APP0126512	2)	Gazette Number: LGKZNG18-2020-DEC
3)	Applicant: PJ K		4)	Applicant Address:
	ID NO. 8410185 Association: FC	067087 DLWENI TAXI ASSOCIATION		40160 MPHUSHENI AREA UMBUMBULU 4110
5)	Existing Licenc ID NO. NOT APP	e Holder: NOT APPLICABLE PLICABLE	6)	Existing Licence Holder Address: NOT APPLICABLE
7)	Type of application	tion: NEW OPERATING LICENCE	8)	Operating Licence Number: NOTAVAILABLE
9)	Vehicle Type: N	IINIBUS	, 10)	1 X 15 (SEATED) + 0 (STANDING)
11)	Region: NINGIZ	MU 1		
12.1	2206PT21004R0	0051023 - FOLWENI TO DURBAN		
	STARTING POINT ON D994, PASSING DEPARTMENT OF AGRICULTURE, NJAPHA STORE, ZAMAKAHLE STORE, CHARLES SABLEO HIGH SCHOOL, NATHANIEN HP SCHOOL, TURN RIGHT R603, LEFT M35, LEFT OLD MAIN ROAD, INTO JEFFELS ROAD, INTO WILCOX ROAD, PASS TRADE CENTRE, RIGHT R102/PROSPECTO ROAD, LEFT N2, LEFT INTO M4, LEFT MOORE ROAD, RIGHT WARWICK AVENUE, INTO UNIVERSITY AVENUE AND PROCEED TO THE UNIVERSITY CAR PARK RANK.			
	RETURN TRIP.			
	FROM UNIVERSITY AVENUE, TURN RIGHT LANCERS ROAD, LEFT WILLS ROAD, LEFT SYRINGA ROAD, LEFT BEREA ROAD, INTO WEST STREET, RIGHT PARK STREET, INTO M4 / INKOSI ALBERT LUTHULI HIGHWAY, LEFT N2, PASS DURBAN INTERNATIONAL AIRPORT, TURN RIGHT PROSPECTON ROAD, LEFT WILCOX ROAD, INTO JEFFELS ROAD, RIGHT M35, PASSING MALUKAZI TOWNSHIP, AFTER MBHOKODWENI BRIDGE, PICK AND DROP OFF PASSENGERS, LEFT NDABEZITHA ROAD AND RANK AT FOLWENI TAXI RANK.			
12.2	2206PT2202JB0	0051019 - 2. FOLWENI TO JACOBS.		
	FROM FOLWENI TAXI RANK ON NDABEZITHA ROAD, PROCEED ALONG NDABEZITHA ROAD, TURN RIGHT M35, TURN LEFT TO OLD MAIN ROAD, INTO JEFFELS ROAD, INTO WILCOX ROAD, PASS TRADE CENTRE, TURN RIGHT TO PROSPECTON ROAD, TURN LEFT INTO N2, PASS DURBAN INTERNATIONAL AIRPORT, LEFT INTO INKOSI ALBERT LUTHULI HIGHWAY, TURN OFF MEREWENT, RIGHT DURANTA ROAD, TURN LEFT LANSDOWNE ROAD, RIGHT LERWICK ROAD, LEFT CHAMBERLAIN ROAD, LEFT BLUFF ROAD, TURN NGHT BLAFOUR ROAD, PROCEED STRAIGHT THEN TURN LEFT INTO TEAKWOOD ROAD, INTO JACOBS ROAD, TURN AROUND AT THE M4 INTERCHANGE, BACK ALONG BALFOUR ROAD, RIGHT INTO QUALITY STREET, LEFT M4 / INKOSI ALBERT LUTHULI HIGHWAY, LEFT N2, RIGHT PROSPECTON ROAD, LEFT OLD MAIN ROAD, RIGHT TO JADWAT STREET, INT ISIPINGO TAXI RANK.			
12.3	2206PT2206MF0	0051020 - 3. FOLWENI TO PROSPECTON.		
	ROAD, TURN RI		MPANY	D, TURN RIGHT M35, PROCEED ALONG M35, LEFT INTO OLD MAIN 7, TURN LEFT TO THE AVENUE EAST, TURN RIGHT PROSPECTON ISIPINGO.
12.4	FROM ISIPINGO PASSING MBHO POLICE STATIO	00051018 - FOLWENI TO ISIPINGO RANK ON JADWAT STREET, RIGHT OLD MAIN ROAD, TURN IKODWENI BRIDGE, DROPPING AND PICKING OF PASSENGE N, NKONKA RESERVE, DODOZA RESERVE, FOLWENI GARAG RANK AND RETURN BACK ON THE SAME ROUTE.	RS GOIN	O M35, PROCEED TOWARDS MALUKAZI TOWNSHIP. AFTER NG TO FOLWENI, PASSING EMATSHENI AMHLOPHE, NSIMBINI, VENI POLICE STATION, TURN LEFT NDABEZITHA ROAD, INTO
12.5	2206PT2209WC0	00051021 - 4. FOLWENI TO WINKELSPRUIT.		
	ROAD, TURN RI AMANZIMTOTI,	GHT INTO KINGSWAY, OVER MBHOKODWENI BRIDGE, PASS	ATHLO	LEFT OLD MAIN ROAD, TURN RIGHT JEFFELS ROAD, INTO JOYNER NE PARK, KINGSWAY HOSPITAL, PROCEED ALONG R102, PASS T TESTING CENTRE, ALONG R102, BECOMING KINGSWAY, INTO
12.6	2206PT2209WC0	00051022 - 5. GOLOKODO RESERVE TO ISIPINGO		
	M35, PASSING A	TAXI RANK ON JADWAT STREET, TURN RIGHT OLD MAIN RO MATSHE AMHLOPHE RESERVE, NKONKA RESERVE, NSIMBI LEFT INTO ENHLE HIGH SCHOOL, TURN AROUND AT ANGLI	NI POLI	RN RIGHT M35, PASSING MALUKAZI TOWNSHIP, PROCEED ALONG CE STATION, TURN LEFT GOLOKODO HIGHWAY, PASS GOLOKODO URCH, RETURN TO ISIPINGO RANK ON THE SAME ROUTE.

		transport Department: Transport Province of KwaZulu-Natal		GAZETTE LGKZNG18-2020-DEC REGION: ALL
1)	Application Num	ber: APP0126513	2)	Gazette Number: LGKZNG18-2020-DEC
3)	Applicant: ND H ID NO. 81111151 Association: NC	48089	4)	Applicant Address: 64 PALMIET ROAD CLARE ESTATE DURBAN 4001
5)	Existing Licence ID NO. NOT APP	Holder: NOT APPLICABLE LICABLE	6)	Existing Licence Holder Address: NOT APPLICABLE
7)	Type of applicat	ion: NEW OPERATING LICENCE	8)	Operating Licence Number: 1285915
9)	Vehicle Type: Bl	S	10)	1 X 61 (SEATED) + 0 (STANDING)
11)	Region: GREAT	ER NORTH		

		transport		GAZETTE
2		Department:		
4	AND	Transport Province of KwaZulu-Natal		REGION: ALL
1)	Application Nur	nber: APP0126514	2)	Gazette Number: LGKZNG18-2020-DEC
3)	Applicant: GS G ID NO. 72020955	CABA	4)	Applicant Address: G 0790 UMLAZI TOWNSHIP UMLAZI , DURBAN KWA ZULU NATAL
5)	Existing Licence ID NO. NOT APF	e Holder: NOT APPLICABLE PLICABLE	6)	4066 Existing Licence Holder Address: NOT APPLICABLE
7)	Type of applicat	tion: NEW OPERATING LICENCE	8)	Operating Licence Number: LKNKZN0128934
9)	Vehicle Type: M	INIBUS	10)	1 X 15 (SEATED) + 0 (STANDING)
11)	Region: NINGIZ	MU 2		
12.1	2202IR239IVY00	048878 - UMLAZI TO QUEEN STREET		
	KING DINGANE, MSHIYENI MEMO WARWICK AVEN STREET, RIGHT	LEFT INTO SIBUSISO MDAKANE ROAD R1902 PICK N' DF DRIAL HOSPITAL, BACK TO MANGOSUTHU HIGHWAY, LE IUE, TURN RIGHT TO WEST STREET DROP PASSENGERS	ROP LEFT IN FT INTO R10 S ALONG WI	OAD LEFT INTO KING DINGANE BORABORA TURN AROUND TO ITO MANGOSUTHU HIGH WAY PICK 'N DROP LEFT INTO PRINCE 02, RIGHT INTO M4, LEFT INTO MOORE ROAD RIGHT INTO EST STREET RIGHT INTO POINT ROAD RIGHT INTO FISHER IELD STREET, LEFT INTO QUEEN STREET TAXI RANK AND
	OR			
		TREET, RIGHT INTO RUSSELL STREET, LEFT INTO LEOP ARKET, AND PROCEED TO THE TAXI RANK.	OLD STREE	T, LEFT INTO MARKET ROAD, INTO THE SERVICE ROAD BEHIND
	RETURN			
				OLD STREET, LEFT INTO MARKET ROAD, INTO WILLIAMS ROAD, CEED TO UMLAZI ALONG THE FORWARD ROUTE IN REVERSE.
	LUTHULI FREEW		ARD ROUTE	AMS ROAD, LEFT INTO MOORE ROAD, INTO INKOSI ALBERT IN REVERSE NB:NO PICKING UP OF PASSENGERS IN THE CBD ON
12.2	2202IR239QA300	0048879 - UMLAZI- DALTON ROAD (INANDA NU).		
	FROM APPROVED TAXI RANK UMLAZI STATION NORTH SIDE SOKESIMBONE ROAD, LEFT INTO KING DINGANE, BORABORA TURN TO KING DINGANE INTO SIBUSISO MDAKANE ROAD BECOMING ROAD R1902, PICK 'N DROP, JOINING SOUTH COAST ROAD, EDWIN SWALES VC DRIVE, M7 RIGHT INTO SARNIA ROAD PASS ROSSBURGH, RIGHT TURN UMBILO ROAD RIGHT TURN GALE STREET TURN RIGHT INTO DALTON ROAD TO APPROVED TAXI STOP IN DALTON ROAD. RETURN. FROM DALTON ROAD, TURN RIGHT INTO WILLIAMS ROAD, INTO SYDNEY ROAD, INTO SARNIA, UMBILO ROAD, INTO EDWIN SWALES VC DRIVE (M7), RIGHT INTO SOUTH COAST ROAD, INTO MANGOSUTHU HIGHWAY (M30), RIGHT INTO ROAD 1902 INTO SIBUSISO MDAKANE AND PROCEED AS PER			
12.3		TE IN REVERSE TO UMLAZI TAXI RANK AT UMLAZI STATI 048880 - UMLAZI - UMLAZI TAXI RANK	ION NORTH	SIDE.
	MDAKANE ROAD	D BECOMING ROAD R1902, PICK AND 'DROP, TURN LEFT	INTO PRINO RCH LANE, 1	EROAD, TURN LEFT INTO KING DINGANE LEFT INTO SIBUSISO DE MCWAYIZENI AND TURN LEFT INTO ISIPINGO OLD MAIN ROAD URN RIGHT INTO NWABI ROAD BACK TO ISIPINGO OLD MAIN E.
12.4	FROM APPROVE BACK INTO KING TURN LEFT INTO	DINGANE LEFT INTO SIBUSISO MDAKANE ROAD BECO	ONE ROAD MING ROAD DAD, TURN I	TURN LEFT KING DINGANE, BORABORA ROAD TURN AROUND R1902 PICK 'N DROP, TURN LEFT INTO PRINCE MCWAHYENZI AND RIGHT INTO R102 TURN LEFT INTO PROSPECTION INDUSTRIAL
12.5	2202IR2395FB00	048882 - UMLAZI - SWANFIELD ROAD (ASHLEY).		
	DINGANE LEFT MSHIYENI MEMO TURN LEFT INTO INTO ALEXANDE RANK IN REVER	SIBUSISO MDAKANE ROAD BECOMING ROAD R1902 PIC DRIAL HOSPITAL TURN LEFT TO R102 UMBILO ROAD, BE D M13 AND TURN LEFT INTO RICHMOND ROAD, TURN RIG RA ROAD TO APPROVED TAXI STOP IN SWANFIELD ROAT SE.	K 'N DROP T REA ROAD / GHT INTO A D, WESTMEI	LEFT KING DINGANE BORABORA TURN AROUND BACK TO KING URN LEFT MANGOSUTHU HIGHWAY PICK 'N DROP PRINCE AND PROCEED INTO AND ALONG THE WESTERN FREEWAY (N3) LEXANDRA ROAD, CLARK ROAD RIGHT INTO MOSS ROAD RIGHT D, AND RETURN ALONG THE SAME ROUTE TO UMLAZI NORTH TAXI
12.6	SUCH PURPOSE ASSOCIATION S IS NOT PERMITT HAVING ENTERI THE PICKING UF THE BOARD.5. A OCCUPY THE R	E32. NO PICK UP OF PASSENGERS WILL BE EFFECTED IN AVE PASSENGERS WHO ARE BEING CONVEYED DIRECT TED WITHOUT THE WRITTEN PERMISSION OF THE LAND ED INTO AN AGREEMENT WITH OTHER OPERATORS ON P OR SETTING DOWN OF PASSENGERS ON SUCH ROUTI IT RANKS, WHETHER ON STREET OR OFF STREET, ONL	N AREAS WH TLY TO THE LORD, A CO A COMMON E IS NOT PE Y THE TAXIS PICKING UI	DROPPED OFF IN AREAS DESIGNATED BY THE MUNICIPALITY FOR HICH DO NOT FALL UNDER THE JURISDICTION OF THE STARTING POINT3. ENTRY OR RANKING ON PRIVATE PROPERTY PY OF WHICH MUST BE SUPPLIED TO THE BOARD.4. WITHOUT ROUTE AS CONTEMPLATED SECTION 88(2)(B) OF ACT 22 OF 2000, RMITTED. A COPY OF SUCH AGREEMENT MUST BE SUPPLIED TO THAT CAN BE ACCOMMODATED IN THE DEMARCATED AREA MAY P OR SETTING DOWN DOWN OF PASSENGERS PERMITTED ON

		transport		GA	ZETTE
2		Department:			NG18-2020-DEC
4	ALTER AND	Transport Province of KwaZulu-Natal		_	ON: ALL
1)	Application Num	1ber: APP0126516	2)	Gazette Number: LGKZN	IG18-2020-DEC
3)	Applicant: T NG ID NO. 73040205	UBANE	4)	Applicant Address: 10 CHAKA ROAD CAVERSHAM PINETOWN 3610	
5)	Existing Licence ID NO. NOT APP	Holder: NOT APPLICABLE	6)	Existing Licence Holder NOT APPLICABLE	Address:
7)	Type of applicat	ion: NEW OPERATING LICENCE	8)	Operating Licence Num	ber: NOTAVAILABLE
9)	Vehicle Type: M		10)	1 X 13 (SEATED) + 0 (ST	ANDING)
11)	Region: DURBA		0		
12.1		0048150 - ST WENDOLINS TO DURBAN			
	2.1 FROM APPRO ROAD, TURN RIC RETURN.	OVED TAXI RANK IN ST WENDOLINS, TURN RIGHT INTO M1 GHT INTO MARKET ROAD, RIGHT INTO SERVICE ROAD BEH	(RICHMC HIND ENG	ND ROAD) TURN RIGHT INTO LISH MARKET, RIGHT INTO W) N3 TURN LEFT INTO OLD DUCHT ARWICK AVENUE RANK NO.107 AND
	TURN LEFT INTO STREET, TURN L	ENDOLINS TAXI RANK ALONG KLAARWATER ROAD TO KLA. O OLD DUTCH ROAD, JOINING ALICE STREET TURN RIGHT LEFT INTO LEOPOLD STREET, LEFT MARKET ROAD, RIGHT ND BACK TO KLAARWATER AND ST WENDOLINS TAXI RANK	INTO SOL SERVICE	DIERS WAY, RIGHT INTO PIN	E STREET, TURN RIGHT INTO RUSSEL
	RIGHT INTO N3,	ENDOLINS TAXI RANK ALONG KLAARWATER ROAD, DERMA TURN LEFT INTO OLD DUTCH ROAD, RIGHT MARKET ROAD E PROCEED TO TAXI RANK NO.107 AND BACK TO LUGAND	D, RIGHT	SERVICE ROAD BEHIND ENG	
	SAVANNA DRIVE TURN RIGHT INT	ENDOLINS TAXI RANK TO WELBEDATCH WEST INTO DERM. E, TURN RIGHT INTO M1, TURN LEFT INTO HANS DETTMAN O STAPLETON ROAD, TURN RIGHT M13, TURN LEFT INTO BEHIND ENGLISH MARKET, RIGHT INTO WARWICK AVENUI XI RANK.	HIGHWA' N3, TURN	((M34) INTO LIMPUS ROAD, I LEFT INTO OLD DUTCH ROA	LEFT INTO (M5) UNDERWOOD ROAD, D, RIGHT MARKET ROAD, RIGHT
12.2	2206R621004R00	0048151 - ST WENDOLINS - DURBAN VIA JACOBS			
	TURN RIGHT INT QUALITY STREE	OLINS TAXI RANK TO WELBEDATCH WEST INTO DERMAR I 'O M1 (HIGGINSON HIGHWAY), TURN LEFT INTO SOUTH CC T, TURN LEFT INTO BALFOUR ROAD INTO JACOBS ROAD, ' RIGHT INTO WARWICK AVENUE TAXI RANK NO.107 WARWI	DAST ROA TURN RIC	D (R102) TURN LEFT INTO BA	ARRIER LANE, TURN LEFT INTO URBAN, TURN LEFT INTO SMITH
12.3	2206R62206RK00	0051171 - ST WENDOLINS TO PINETOWN			
	HOSPITAL ROAD LEFT INTO M1 (F RIGHT INTO ALE	ED TAXI RANK IN ST WENDOLINS TURN RIGHT INTO M1 (RIG), LEFT INTO MARIANHILL HOSPITAL TAXI RANK AND BACK RICHMOND ROAD) TURN LEFT INTO WESTMEAD ROAD, TUF XANDER ROAD, TURN LEFT INTO M1 (RICHMOND ROAD) B N TAXI RANK AND BACK TO ST WENDOLINS TAXI RANK.	(INTO HO RN RIGHT	SPITAL ROAD, TURN LEFT IN INTO CIRCUIT ROAD, TURN	TO ABBOT FRANCIS ROAD, TURN RIGHT INTO CLARK ROAD, TURN
	ROAD), TURN LE HOSPITAL ROAD INTO CIRCUIT RO	OLINS TAXI RANK ALONG KLAARWATER ROAD TO KLAARV FT INTO ABBOT FRANCIS ROAD, TURN RIGHT INTO HOSPI D, TURN LEFT INTO ABBOT FRANCIS ROAD, TURN LEFT INT OAD, TURN RIGHT INTO CLARK ROAD, TURN RIGHT INTO A RN RIGHT INTO ANDERSON ROAD STRAIGHT INTO ANDERS KI RANK.	ITAL ROA TO M1 (RIC ALEXAND	D, LEFT INTO MARIANHILL HO CHMOND ROAD) TURN LEFT I ER ROAD, TURN LEFT INTO N	OSPITAL TAXI RANK AND BACK INTO NTO WESTMEAD ROAD, TURN RIGHT I1 (RICHMOND ROAD) BECOMING OLD
	INTO M1 (RICHM RANK AND BACK WESTMEAD ROA (RICHMOND ROA	OLINS TAXI RANK INTO KLAARWATER ROAD, RIGHT INTO I IOND ROAD), TURN LEFT INTO ABBOT FRANCIS ROAD, TUF (INTO HOSPITAL ROAD, TURN LEFT INTO ABBOT FRANCIS AD, TURN RIGHT INTO CIRCUIT ROAD, TURN RIGHT INTO C AD) BECOMING OLD MAIN ROAD, TURN RIGHT INTO ANDEF IANK KLAARWATER TAXI RANK AND ST WENDOLINS TAXI F	RN RIGHT BROAD, T LARK RO RSON RO	INTO HOSPITAL ROAD, LEFT URN LEFT INTO M1 (RICHMO AD, TURN RIGHT INTO ALEXA	INTO MARIANHILL HOSPITAL TAXI ND ROAD) TURN LEFT INTO NDER ROAD, TURN LEFT INTO M1
	TURN LEFT INTO HOSPITAL TAXI I INTO WESTMEA	OLINS TAXI RANK TO WELDEDATCH WEST INTO DERMAT F) M1 (RICHMOND ROAD) TURN LEFT INTO ABBOT FRANCIS RANK AND BACK INTO HOSPITAL ROAD, TURN LEFT INTO / D ROAD, TURN RIGHT INTO CIRCUIT ROAD, TURN RIGHT IN ROAD) BECOMING OLD MAIN ROAD.	s road, t Abbot ff	JRN RIGHT INTO HOSPITAL F ANCIS ROAD, TURN LEFT IN	ROAD, LEFT INTO MARIANHILL TO M1 (RICHMOND ROAD) TURN LEFT
12.4	2206R62209WC0	0048152 - ST WENDOLINS TO ISIPINGO			
	TURN RIGHT INT OLD MAIN ROAD	OLINS TAXI RANK TO WELBEDACTH WEST INTO DERMAT F O M1 (HIGGINSON HIGHWAY), TURN LEFT INTO SOUTH CC (M35), RIGHT ALEXANDER AVENUE INTO TAXI RANK AND	DAST ROA	D (R102) TURN LEFT INTO PR	RINCE MCWAYIZENI DRIVE, LEFT INTO
12.5	FROM ST WEND TO KLAARWATE	IS114471 - ST WENDOLINS TO RK KHAN HOSPITAL OLINS TAXI RANK TURN LEFT TO M1, PICK UP PASSENGEF R ROAD (NO PICK UP OF PASSENGERS), AND RIGHT TO SI I TURN RIGHT TO RANK NO 109 OPPOSITE RK KHAN HOSP OLITE	HALLCRO	SS ROAD, LEFT TO RK KHAN	CIRCLE, SET DOWN PASSSENGERS
	FROM ST WEND	OLINS TAXI RANK, LEFT TO M1, PICK UP PASSENGERS, LE TO RK KHAN HOSPITAL AND RETURN ON THE SAME ROUT			IG DOWN OF PASSENGERS, RIGHT TO

		transport Department: Transport Province of KwaZulu-Natal		GAZETTE LGKZNG18-2020-DEC REGION: ALL
1	Application Nur	nber: APP0126517		Gazette Number: LGKZNG18-2020-DEC
1) 3)	Applicant: KD M ID NO. 7012025	IKHIZE	2) 4) S ASS.	Applicant Address: 2649 ILANGA CHASE WELBEDATCH WEST CHATSWORTH 4092
5)	Existing Licence ID NO. NOT APP	e Holder: NOT APPLICABLE PLICABLE	6)	Existing Licence Holder Address: NOT APPLICABLE
7)	Type of applicat	tion: NEW OPERATING LICENCE	8)	Operating Licence Number: NOTAVAILABLE
9)	Vehicle Type: M	INIBUS	10)	1 X 15 (SEATED) + 0 (STANDING)
11)	Region: DURBA	N WEST		
12.1	2206R621004R0	0048150 - ST WENDOLINS TO DURBAN		
				ND ROAD) TURN RIGHT INTO N3 TURN LEFT INTO OLD DUCHT ISH MARKET, RIGHT INTO WARWICK AVENUE RANK NO.107 AND
	TURN LEFT INTO STREET, TURN	O OLD DUTCH ROAD, JOINING ALICE STREET TUI	RN RIGHT INTO SOL AD, RIGHT SERVICE	R, TURN LEFT INTO M1 (RICHMOND ROAD) TURN RIGHT INTO N3 DIERS WAY, RIGHT INTO PINE STREET, TURN RIGHT INTO RUSSEL ROAD TO ENGLISH MARKET, RIGHT INTO WARWICK AVENUE
	RIGHT INTO N3,		RKET ROAD, RIGHT S	O LUGANDA, TURN LEFT INTO INTAKE ROAD, TURN LEFT M1 TURN SERVICE ROAD BEHIND ENGLISH MARKET, TURN LEFT INTO WENDOLINS TAXI RANK.
	SAVANNA DRIVI TURN RIGHT IN SERVICE ROAD WENDOLINS TA	E, TURN RIGHT INTO M1, TURN LEFT INTO HANS FO STAPLETON ROAD, TURN RIGHT M13, TURN L BEHIND ENGLISH MARKET, RIGHT INTO WARWIG XI RANK.	DETTMAN HIGHWAY EFT INTO N3, TURN CK AVENUE TAXI RA	TO LUGANDA TURN RIGHT INTO THORNTREE AVENUE JOINING (M34) INTO LIMPUS ROAD, LEFT INTO (M5) UNDERWOOD ROAD, LEFT INTO OLD DUTCH ROAD, RIGHT MARKET ROAD, RIGHT NK NO.107 AND BACK TO WELBEDATCH WEST AND ST
12.2	2206R621004R0	0048151 - ST WENDOLINS - DURBAN VIA JACOBS	i	
	TURN RIGHT IN QUALITY STREE	FO M1 (HIGGINSON HIGHWAY), TURN LEFT INTO	SOUTH COAST ROA BS ROAD, TURN RIG	RN RIGHT INTO THORNTREE AVENUE JOINING SAVANNA DRIVE, D (R102) TURN LEFT INTO BARRIER LANE, TURN LEFT INTO HT INTO M4 PROCEED TO DURBAN, TURN LEFT INTO SMITH JE AND RETURN TO ST WENDOLINS TAXI RANK.
12.3	2206R62206RK0	0051171 - ST WENDOLINS TO PINETOWN		
	HOSPITAL ROAD LEFT INTO M1 (F RIGHT INTO ALE	D, LEFT INTO MARIANHILL HOSPITAL TAXI RANK A RICHMOND ROAD) TURN LEFT INTO WESTMEAD	AND BACK INTO HOS ROAD, TURN RIGHT D ROAD) BECOMING	ROAD) TURN LEFT INTO ABBOT FRANCIS ROAD, TURN RIGHT INTO SPITAL ROAD, TURN LEFT INTO ABBOT FRANCIS ROAD, TURN INTO CIRCUIT ROAD, TURN RIGHT INTO CLARK ROAD, TURN I OLD MAIN ROAD, TURN RIGHT INTO ANDERSON ROAD STRAIGHT
	ROAD), TURN LE HOSPITAL ROAD	EFT INTO ABBOT FRANCIS ROAD, TURN RIGHT IN 0, TURN LEFT INTO ABBOT FRANCIS ROAD, TURN OAD, TURN RIGHT INTO CLARK ROAD, TURN RIG RN RIGHT INTO ANDERSON ROAD STRAIGHT INT	NTO HOSPITAL ROAE N LEFT INTO M1 (RIC NT INTO ALEXANDE	JRN RIGHT INTO INTAKE ROAD, TURN LEFT INTO M1 (RICHMOND D, LEFT INTO MARIANHILL HOSPITAL TAXI RANK AND BACK INTO HMOND ROAD) TURN LEFT INTO WESTMEAD ROAD, TURN RIGHT IR ROAD, TURN LEFT INTO M1 (RICHMOND ROAD) BECOMING OLD RANK AND BACK TO KLAARWATER TAXI RANK AND ST
	INTO M1 (RICHM RANK AND BAC WESTMEAD RO. (RICHMOND RO	IOND ROAD), TURN LEFT INTO ABBOT FRANCIS F K INTO HOSPITAL ROAD, TURN LEFT INTO ABBOT AD, TURN RIGHT INTO CIRCUIT ROAD, TURN RIG	ROAD, TURN RIGHT T FRANCIS ROAD, TU HT INTO CLARK ROA ITO ANDERSON ROA	ROAD TO LUGANDA, TURN LEFT INTO INTAKE ROAD, TURN LEFT INTO HOSPITAL ROAD, LEFT INTO MARIANHILL HOSPITAL TAXI JRN LEFT INTO M1 (RICHMOND ROAD) TURN LEFT INTO AD, TURN RIGHT INTO ALEXANDER ROAD, TURN LEFT INTO M1 AD STRAIGHT INTO ANDERSON TAXI RANK AND BACK INTO
	TURN LEFT INTO HOSPITAL TAXI INTO WESTMEA	O M1 (RICHMOND ROAD) TURN LEFT INTO ABBOT RANK AND BACK INTO HOSPITAL ROAD, TURN LI	T FRANCIS ROAD, TU EFT INTO ABBOT FR	AN RIGHT TO THORNTREE AVENUE JOINING SAVANNA DRIVE, JRN RIGHT INTO HOSPITAL ROAD, LEFT INTO MARIANHILL JANCIS ROAD, TURN LEFT INTO M1 (RICHMOND ROAD) TURN LEFT K ROAD, TURN RIGHT INTO ALEXANDER ROAD, TURN LEFT INTO
12.4	2206R62209WC0	00048152 - ST WENDOLINS TO ISIPINGO		
	TURN RIGHT IN OLD MAIN ROAD	FO M1 (HIGGINSON HIGHWAY), TURN LEFT INTO 0 (M35), RIGHT ALEXANDER AVENUE INTO TAXI F	SOUTH COAST ROA ANK AND BACK TO	RN RIGHT INTO THORNTREE AVENUE JOINING SAVANNA DRIVE, D (R102) TURN LEFT INTO PRINCE MCWAYIZENI DRIVE, LEFT INTO WELBEDATCH WEST AND ST WENDOLINS TAXI RANK.
12.5	FROM ST WEND TO KLAARWATE ONLY AND THEN ALTERNATIVE F	R ROAD (NO PICK UP OF PASSENGERS), AND RI N TURN RIGHT TO RANK NO 109 OPPOSITE RK KH OUTE	ASSENGERS, LEFT 1 GHT TO SHALLCROS HAN HOSPITAL AND	TO HANS DETMAN HIGHWAY (M34), PICK UP PASSENGERS, RIGHT SS ROAD, LEFT TO RK KHAN CIRCLE, SET DOWN PASSSENGERS RETURN ON THE SAME ROUTE TO ST WENDOLINS TAXI RANK
	FROM ST WEND			KHAN CIRCLE, ONLY SETTING DOWN OF PASSENGERS, RIGHT TO WENDOLINS TAXI RANK.

		transport Department:		GAZETTE
		Transport		LGKZNG18-2020-DEC REGION: ALL
	AND	Province of KwaZulu-Natal		
3)	Applicant: KD M ID NO. 70120257		2) 4)	Gazette Number: LGKZNG18-2020-DEC Applicant Address: 2649 ILANGA CHASE WELBEDATCH WEST CHATSWORTH 4092
	Existing Licence ID NO. NOT APP	e Holder: NOT APPLICABLE LICABLE	6)	Existing Licence Holder Address: NOT APPLICABLE
7)	Type of applicat	ion: NEW OPERATING LICENCE	8)	Operating Licence Number: NOTAVAILABLE
	Vehicle Type: M Region: DURBA		10)	1 X 12 (SEATED) + 0 (STANDING)
12.1		0048150 - ST WENDOLINS TO DURBAN		
	2.1 FROM APPRO ROAD, TURN RIC RETURN.	DVED TAXI RANK IN ST WENDOLINS, TURN RIGHT INTO M1 SHT INTO MARKET ROAD, RIGHT INTO SERVICE ROAD BEH	(RICHMC IIND ENG	OND ROAD) TURN RIGHT INTO N3 TURN LEFT INTO OLD DUCHT LISH MARKET, RIGHT INTO WARWICK AVENUE RANK NO.107 AND
	TURN LEFT INTO STREET, TURN I	OLD DUTCH ROAD, JOINING ALICE STREET TURN RIGHT I	INTO SOL SERVICE	R, TURN LEFT INTO M1 (RICHMOND ROAD) TURN RIGHT INTO N3 LDIERS WAY, RIGHT INTO PINE STREET, TURN RIGHT INTO RUSSEL E ROAD TO ENGLISH MARKET, RIGHT INTO WARWICK AVENUE
	RIGHT INTO N3,		D, RIGHT	TO LUGANDA, TURN LEFT INTO INTAKE ROAD, TURN LEFT M1 TURN SERVICE ROAD BEHIND ENGLISH MARKET, TURN LEFT INTO I WENDOLINS TAXI RANK.
	SAVANNA DRIVE TURN RIGHT INT	E, TURN RIGHT INTO M1, TURN LEFT INTO HANS DETTMAN O STAPLETON ROAD, TURN RIGHT M13, TURN LEFT INTO I BEHIND ENGLISH MARKET, RIGHT INTO WARWICK AVENUE	HIGHWA' N3, TURN	TO LUGANDA TURN RIGHT INTO THORNTREE AVENUE JOINING Y (M34) INTO LIMPUS ROAD, LEFT INTO (M5) UNDERWOOD ROAD, N LEFT INTO OLD DUTCH ROAD, RIGHT MARKET ROAD, RIGHT ANK NO.107 AND BACK TO WELBEDATCH WEST AND ST
12.2		0048151 - ST WENDOLINS - DURBAN VIA JACOBS		
	TURN RIGHT INT QUALITY STREE	O M1 (HIGGINSON HIGHWAY), TURN LEFT INTO SOUTH CO	AST ROA	RN RIGHT INTO THORNTREE AVENUE JOINING SAVANNA DRIVE, AD (R102) TURN LEFT INTO BARRIER LANE, TURN LEFT INTO AHT INTO M4 PROCEED TO DURBAN, TURN LEFT INTO SMITH UE AND RETURN TO ST WENDOLINS TAXI RANK.
12.3		0051171 - ST WENDOLINS TO PINETOWN		
	HOSPITAL ROAD LEFT INTO M1 (F RIGHT INTO ALE), LEFT INTO MARIANHILL HOSPITAL TAXI RANK AND BACK RICHMOND ROAD) TURN LEFT INTO WESTMEAD ROAD, TUF	INTO HO RN RIGHT	ROAD) TURN LEFT INTO ABBOT FRANCIS ROAD, TURN RIGHT INTO DSPITAL ROAD, TURN LEFT INTO ABBOT FRANCIS ROAD, TURN I INTO CIRCUIT ROAD, TURN RIGHT INTO CLARK ROAD, TURN G OLD MAIN ROAD, TURN RIGHT INTO ANDERSON ROAD STRAIGHT
	ROAD), TURN LE HOSPITAL ROAD INTO CIRCUIT R	EFT INTO ABBOT FRANCIS ROAD, TURN RIGHT INTO HOSPI' , TURN LEFT INTO ABBOT FRANCIS ROAD, TURN LEFT INT OAD, TURN RIGHT INTO CLARK ROAD, TURN RIGHT INTO A NA RIGHT INTO ANDERSON ROAD STRAIGHT INTO ANDERS	TAL ROA O M1 (RIO LEXANDI	URN RIGHT INTO INTAKE ROAD, TURN LEFT INTO M1 (RICHMOND D, LEFT INTO MARIANHILL HOSPITAL TAXI RANK AND BACK INTO CHMOND ROAD) TURN LEFT INTO WESTMEAD ROAD, TURN RIGHT ER ROAD, TURN LEFT INTO M1 (RICHMOND ROAD) BECOMING OLD I RANK AND BACK TO KLAARWATER TAXI RANK AND ST
	INTO M1 (RICHM RANK AND BACK WESTMEAD ROA (RICHMOND ROA	OND ROAD), TURN LEFT INTO ABBOT FRANCIS ROAD, TUR (INTO HOSPITAL ROAD, TURN LEFT INTO ABBOT FRANCIS DO, TURN RIGHT INTO CIRCUIT ROAD, TURN RIGHT INTO CI	N RIGHT ROAD, T LARK RO SON RO	ROAD TO LUGANDA, TURN LEFT INTO INTAKE ROAD, TURN LEFT TINTO HOSPITAL ROAD, LEFT INTO MARIANHILL HOSPITAL TAXI URN LEFT INTO M1 (RICHMOND ROAD) TURN LEFT INTO MAD, TURN RIGHT INTO ALEXANDER ROAD, TURN LEFT INTO M1 AD STRAIGHT INTO ANDERSON TAXI RANK AND BACK INTO
	TURN LEFT INTO HOSPITAL TAXI INTO WESTMEA M1 (RICHMOND) M1 (RICHMOND ROAD) TURN LEFT INTO ABBOT FRANCIS RANK AND BACK INTO HOSPITAL ROAD, TURN LEFT INTO A D ROAD, TURN RIGHT INTO CIRCUIT ROAD, TURN RIGHT IN ROAD) BECOMING OLD MAIN ROAD.	ROAD, T ABBOT FF	RN RIGHT TO THORNTREE AVENUE JOINING SAVANNA DRIVE, URN RIGHT INTO HOSPITAL ROAD, LEFT INTO MARIANHILL RANCIS ROAD, TURN LEFT INTO M1 (RICHMOND ROAD) TURN LEFT RK ROAD, TURN RIGHT INTO ALEXANDER ROAD, TURN LEFT INTO
12.4		0048152 - ST WENDOLINS TO ISIPINGO		
12.5	TURN RIGHT INT OLD MAIN ROAD		DAST ROA	RN RIGHT INTO THORNTREE AVENUE JOINING SAVANNA DRIVE, AD (R102) TURN LEFT INTO PRINCE MCWAYIZENI DRIVE, LEFT INTO WELBEDATCH WEST AND ST WENDOLINS TAXI RANK.
12.5	FROM ST WEND TO KLAARWATE	OLINS TAXI RANK TURN LEFT TO M1, PICK UP PASSENGEF R ROAD (NO PICK UP OF PASSENGERS), AND RIGHT TO SH I TURN RIGHT TO RANK NO 109 OPPOSITE RK KHAN HOSPI	ALLCRO	TO HANS DETMAN HIGHWAY (M34), PICK UP PASSENGERS, RIGHT DSS ROAD, LEFT TO RK KHAN CIRCLE, SET DOWN PASSSENGERS D RETURN ON THE SAME ROUTE TO ST WENDOLINS TAXI RANK
	FROM ST WEND			K KHAN CIRCLE, ONLY SETTING DOWN OF PASSENGERS, RIGHT TO WENDOLINS TAXI RANK.

		transport		GAZETTE
2		Department:		LGKZNG18-2020-DEC
4	ALL SALE	Transport Province of KwaZulu-Natal		REGION: ALL
1)	Application Num	nber: APP0126519	2)	Gazette Number: LGKZNG18-2020-DEC
3)	Applicant: KD M ID NO. 70120257	IKHIZE	4)	Applicant Address: 2649 ILANGA CHASE WELBEDATCH WEST CHATSWORTH
5)	Existing Licence ID NO. NOT APF	e Holder: NOT APPLICABLE PLICABLE	6)	4092 Existing Licence Holder Address: NOT APPLICABLE
7)	Type of applicat	ion: NEW OPERATING LICENCE	8)	Operating Licence Number: NOTAVAILABLE
9)	Vehicle Type: M		10)	1 X 15 (SEATED) + 0 (STANDING)
11)	Region: DURBA			
12.1		0048150 - ST WENDOLINS TO DURBAN		
				IND ROAD) TURN RIGHT INTO N3 TURN LEFT INTO OLD DUCHT LISH MARKET, RIGHT INTO WARWICK AVENUE RANK NO.107 AND
	TURN LEFT INTO STREET, TURN I	OOLD DUTCH ROAD, JOINING ALICE STREET TURN RIG	GHT INTO SOL	R, TURN LEFT INTO M1 (RICHMOND ROAD) TURN RIGHT INTO N3 DIERS WAY, RIGHT INTO PINE STREET, TURN RIGHT INTO RUSSEL ROAD TO ENGLISH MARKET, RIGHT INTO WARWICK AVENUE
	RIGHT INTO N3,		ROAD, RIGHT	TO LUGANDA, TURN LEFT INTO INTAKE ROAD, TURN LEFT M1 TURN SERVICE ROAD BEHIND ENGLISH MARKET, TURN LEFT INTO ' WENDOLINS TAXI RANK.
	SAVANNA DRIVE TURN RIGHT IN SERVICE ROAD WENDOLINS TA	E, TURN RIGHT INTO M1, TURN LEFT INTO HANS DETTN TO STAPLETON ROAD, TURN RIGHT M13, TURN LEFT IN BEHIND ENGLISH MARKET, RIGHT INTO WARWICK AVE XI RANK.	MAN HIGHWAN ITO N3, TURN	TO LUGANDA TURN RIGHT INTO THORNTREE AVENUE JOINING Y (M34) INTO LIMPUS ROAD, LEFT INTO (M5) UNDERWOOD ROAD, I LEFT INTO OLD DUTCH ROAD, RIGHT MARKET ROAD, RIGHT INK NO.107 AND BACK TO WELBEDATCH WEST AND ST
12.2	2206R621004R0	0048151 - ST WENDOLINS - DURBAN VIA JACOBS		
	TURN RIGHT IN QUALITY STREE	O M1 (HIGGINSON HIGHWAY), TURN LEFT INTO SOUTH	H COAST ROA AD, TURN RIG	RN RIGHT INTO THORNTREE AVENUE JOINING SAVANNA DRIVE, AD (R102) TURN LEFT INTO BARRIER LANE, TURN LEFT INTO HIT INTO M4 PROCEED TO DURBAN, TURN LEFT INTO SMITH UE AND RETURN TO ST WENDOLINS TAXI RANK.
12.3	2206R62206RK0	0051171 - ST WENDOLINS TO PINETOWN		
	HOSPITAL ROAD LEFT INTO M1 (F RIGHT INTO ALE), LEFT INTO MARIANHILL HOSPITAL TAXI RANK AND B. RICHMOND ROAD) TURN LEFT INTO WESTMEAD ROAD,	ÀCK INTO HO: , TURN RIGHT D) BECOMING	ROAD) TURN LEFT INTO ABBOT FRANCIS ROAD, TURN RIGHT INTO SPITAL ROAD, TURN LEFT INTO ABBOT FRANCIS ROAD, TURN 'INTO CIRCUIT ROAD, TURN RIGHT INTO CLARK ROAD, TURN G OLD MAIN ROAD, TURN RIGHT INTO ANDERSON ROAD STRAIGHT
	ROAD), TURN LE HOSPITAL ROAD INTO CIRCUIT R	EFT INTO ABBOT FRANCIS ROAD, TURN RIGHT INTO HO , TURN LEFT INTO ABBOT FRANCIS ROAD, TURN LEFT OAD, TURN RIGHT INTO CLARK ROAD, TURN RIGHT INTO RN RIGHT INTO ANDERSON ROAD STRAIGHT INTO AND	OSPITAL ROAL INTO M1 (RIC TO ALEXANDE	URN RIGHT INTO INTAKE ROAD, TURN LEFT INTO M1 (RICHMOND D, LEFT INTO MARIANHILL HOSPITAL TAXI RANK AND BACK INTO CHMOND ROAD) TURN LEFT INTO WESTMEAD ROAD, TURN RIGHT ER ROAD, TURN LEFT INTO M1 (RICHMOND ROAD) BECOMING OLD RANK AND BACK TO KLAARWATER TAXI RANK AND ST
	INTO M1 (RICHM RANK AND BACI WESTMEAD RO. (RICHMOND RO.	IOND ROAD), TURN LEFT INTO ABBOT FRANCIS ROAD, < INTO HOSPITAL ROAD, TURN LEFT INTO ABBOT FRAN AD, TURN RIGHT INTO CIRCUIT ROAD, TURN RIGHT INT	TURN RIGHT NCIS ROAD, TO TO CLARK ROA IDERSON ROA	ROAD TO LUGANDA, TURN LEFT INTO INTAKE ROAD, TURN LEFT INTO HOSPITAL ROAD, LEFT INTO MARIANHILL HOSPITAL TAXI URN LEFT INTO M1 (RICHMOND ROAD) TURN LEFT INTO AD, TURN RIGHT INTO ALEXANDER ROAD, TURN LEFT INTO M1 AD STRAIGHT INTO ANDERSON TAXI RANK AND BACK INTO
	TURN LEFT INTO HOSPITAL TAXI INTO WESTMEA) M1 (RICHMOND ROAD) TURN LEFT INTO ABBOT FRAN RANK AND BACK INTO HOSPITAL ROAD, TURN LEFT IN	ICIS ROAD, TU	RN RIGHT TO THORNTREE AVENUE JOINING SAVANNA DRIVE, URN RIGHT INTO HOSPITAL ROAD, LEFT INTO MARIANHILL RANCIS ROAD, TURN LEFT INTO M1 (RICHMOND ROAD) TURN LEFT IK ROAD, TURN RIGHT INTO ALEXANDER ROAD, TURN LEFT INTO
12.4	2206R62209WC0	0048152 - ST WENDOLINS TO ISIPINGO		
	TURN RIGHT IN	TO M1 (HIGGINSON HIGHWAY), TURN LEFT INTO SOUTH	H COAST ROA	RN RIGHT INTO THORNTREE AVENUE JOINING SAVANNA DRIVE, AD (R102) TURN LEFT INTO PRINCE MCWAYIZENI DRIVE, LEFT INTO WELBEDATCH WEST AND ST WENDOLINS TAXI RANK.
12.5	FROM ST WEND TO KLAARWATE ONLY AND THEN ALTERNATIVE R	R ROAD (NO PICK UP OF PASSENGERS), AND RIGHT T I TURN RIGHT TO RANK NO 109 OPPOSITE RK KHAN HO OUTE	O SHALLCRO	TO HANS DETMAN HIGHWAY (M34), PICK UP PASSENGERS, RIGHT SS ROAD, LEFT TO RK KHAN CIRCLE, SET DOWN PASSSENGERS RETURN ON THE SAME ROUTE TO ST WENDOLINS TAXI RANK KHAN CIRCLE, ONLY SETTING DOWN OF PASSENGERS, RIGHT TO
		TO RK KHAN HOSPITAL AND RETURN ON THE SAME R		

		transport		GAZETTE
2		Department: Transport		LGKZNG18-2020-DEC REGION: ALL
	SAME SAME	Province of KwaZulu-Natal		
1)	Application Num	ber: APP0126515	2)	Gazette Number: LGKZNG18-2020-DEC
3)	Applicant: ND H ID NO. 81111151 Association: NC	48089	4)	Applicant Address: 64 PALMIET ROAD CLARE ESTATE DURBAN 4001
5)	Existing Licence ID NO. NOT APP	Holder: NOT APPLICABLE	6)	Existing Licence Holder Address: NOT APPLICABLE
7)	Type of applicat	ion: NEW OPERATING LICENCE	8)	Operating Licence Number: 1323109
9)	Vehicle Type: BU	SL	10)	1 X 36+ (SEATED) + 0 (STANDING)
11)	Region: GREAT			
12.1	HIPPOMERE INWARD JOURN THE TERMINUS QUARRY ROAD AVENUE, BEREA ALTERNATE:	AT KENNEDY ROAD, CLARE ESTATE, THEN ALON WEST, CLARE ROAD, RANDLES ROAD, INTO BRIC ROAD NORTH, OLD DUTCH ROAD, ALICE STREE T, RIGHT INTO GREY STREET ALONG GREY STRE	KFIELD ROAD, JAN T, CATO STREET, V), LEFT INTO UMGENI ROAD, MAIN ROAD 444 (R628) FREEWAY INTO I SMUTHS HIGHWAY, WESTRIDGE OVER PASS BRIDGE, RAMSAY WINDER STREET, POINT ROAD TO TERMINUS AT SIGNAL ROAD. MMERCIAL ROAD LEFT INTO FIELD STREET RIGHT INTO SOLDIERS
	2. ALICE STREET BOAD.	INTO SOLDIERS WAY RIGHT INTO QUEEN STREI	ET INTO RUSSEL S	STREET INTO LOEOPLOD STREET, MARKET ROAD, CANNONGATE
	STANGER STRE ROAD SOLDIERS TERMINUS CAN	L POINT AT THE END OF POINT ROAD NEAR SIGN ET SOMTSEU ROAD, NMR AVENUE, WALNUT ROA 5 WAY) INTO SOLDIERS WAY BUS RANK THEN FIE DNGATE ROAD, WESTERN FREEWAY, GLIDE OFF 0 TERMINUS AT KENNEDY ROAD.	AD, ORDNANCE RO ELD STREET, LEOP	ONG POINT ROAD, BAY TERRACE, VICTORIA EMBANKMENT, DAD, SOLDIERS WAY(ALTERNATE STANGER STREET, ORDNANCE OLD STREET (ALTERNATE WARWICK AVENUE, VICTORIA BUS /AY ON TO GARTH ROAD, WATERFALL ROAD, RANDLES ROAD,
	AVENUE, BEREA INTO SOLDIERS WINDER STREE OUTWARD JOUF	NORTH ROAD, OLD DUTCH ROAD, ALICE STREE WAY BUS RANK THEN PRINCE EDWARD STREET. T, POINT ROAD TO AUTHORISED TERMINUS AT EI NNEY:	T, THEN ALICE STR , SOLDIERS WAY, (ND OF POINT ROA	FREEWAY, FREEWAY THEN GLIDE OFF FREEWAY ONTO RAMSAY REET, OLD FORT ROAD, SOLDIERS WAY, INTO SOLDIERS WAY, COMMERCIAL ROAD, PRINCE ALFRED STREET, CATO STREET, D NEAR SIGNAL ROAD. POINT ROAD, BAY TERRACE, VICTORIA EMBANKMENT, STANGER
	STREET, SOMTS ALTERNATELY: STANGER STRE	EU ROAD, NMR AVENUE, WALNUT ROAD, ORDNA ET, ORDNANCE ROAD, SOLDIERS WAY, INTO SOL	ANCE ROAD, SOLD	IERS WAY. RAND THEN FIELD STREET, LEOPOLD STREET, WARWICK AVENUE,
		, CLARE ROAD, SPENCER ROAD, QUARRY ROAD		ESTERN FREEWAY ONTO GARTH ROAD, WATERFALL ROAD, Y ROAD TERMINUS.
	RANDLES ROAD STREET, THEN A	GLIDE INTO FREEWAY, FREEWAY, GLIDE OFF FF LLICE STREET, OLD FORT ROAD, SOLDIERS WY, I OAD, PRINCE ALFRED STREET, WINDER STREET,	REEWAY ONTO RA	RY ROAD EAST, THEN ALONG ALPINE ROAD, BRICKFIELD ROAD, MSAY AVENUE, BEREA ROAD NORTH, OLD DUTCH ROAD, ALICE AY BUS RANK, THEN PRINCE EDWARD STREET, SOLDIERS WAY, AUTHORISED TERMINUS AT THE END OF POINT ROAD NEAR
	THE TERMINAL F STREET, ORDNA JAN SMUTS HIGI INTO UMGENI R	POINT AT THE END OF POINT ROAD NEAR SIGNAL INCE ROAD, SOLDIERS WAY BUS RANK, FIELD ST HWAY, BRICKFIELD ROAD, ALPINE ROAD, ACROS DAD (OPPOSITE MAKRO) RIGHT INTO ALPINE ROA	FREET, LEOPOLD S S UMGENI ROAD II AD.	NINT ROAD, BAY TERRACE, VICTORIA EMBANKMENT, STANGER STREET, MARKET ROAD, CANONGATE ROAD, BEREA ROAD SOUTH, NTO INTERSITE AVENUE, LEFT INTO ROYAL PALM AVENUE LEFT
	STANGER STRE	ET, SOMTSEU ROAD, NMR AVENUE, WALNUT ROA	AD, ORDNANCE RO	,
	ALTERNATIVELY WARWICK AVEN ALPINE ROAD, C	Y: UE, VICTORIA BUS TERMINUS, CANONGATE ROA MUARRY ROAD EAST TERMINUS AT ALPINE ROAD.	D, WESTERN FREI	EWAY, GLIDE OFF WESTERN FREEWAY ONTO BRICKFIELD ROAD,
	ROAD, RANDLES ALICE STREET, WAY, COMMERC POINT ROAD NE	EY: AT HARBOTTLE ROAD, CENTRE STREET CORNEF 5 ROAD, GLIDE INTO FREEWAY, FREEWAY GLIDE THEN ALICE STREET, OLD FORT ROAD, SOLDIERS 21AL ROAD, PRINCE ALFRED STREET, CATO STRE AR SIGNAL ROAD.	OFF FREEWAY ON S WAY, INTO SOLIE	RBOTTLE ROAD, WEST ROAD, CRESCENT STREET, BRICKFIELD ITO RAMSAY AVENUE, BEREA ROAD NORTH, OLD DUTCH ROAD, DERS WAY BUS RANK, THEN PRINCE EDWARD STREET, SOLDIERS IET, POINT ROAD TO AUTHORISED TERMINUS AT THE END OF
		POINT AT THE END OF POINT ROAD NEAR SIGNA ET, SOMTSEU ROAD, NMR AVENUE, WALNUT ROA		DNG POINT ROAD, BAY TERRACE, VICTORIA AMBANKMENT, DAD, SOLDIERS WAY.
		ET, ORDNANCE STREET, SOLDIERS WAY, INTO S	OLDIERS WAY BUS	S RANK, THEN FIELD STREET, LEOPOLD STREET.
	WARWICK AVEN CRESCENT STR NOTE:	UE, VICTORIA BUS TERMINUS, CANONGATE ROA EET, CENTRE STREET, HARBOTTLE ROAD TERMI		EWAY GLIDE OFF WESTERN FREEWAY ONTO BRICKFILED ROAD,
	2. RANK MANAG 3. THERE SHALL ROUTE: PALMIE INWARD JOURN			
	ONTO RAMSAY WAY BUS RANK	AVENUE, BEREA NORTH, OLD DUTCH ROAD, ALIC	CE STREET, THEN A MMERCIAL ROAD, I	RANDLES ROAD, GLIDE INTO FREEWAY, FREEWAY GLIDE OFF ALICE STREET, OLD FORT ROAD, SOLDIERS WAY, INTO SOLDIERS PRINCE ALFRED STREET, CATO STREET, WINDER STREET, POINT D.

transport GAZETTE Department: LGKZNG18-2020-DEC Transport **REGION: ALL** Province of KwaZulu-Natal OUTWARD JOURNEY FROM TERMINAL POINT AT THE END OF POINT ROAD NEAR SIGNAL ROAD, THEN ALONG POINT ROAD, BAY TERRACE, VICTORIA EMBANKMENT, STANGER STREET, SOMTSEU ROAD, NMR AVENUE, WALNUT ROAD, ORDNANCE ROAD, SOLDIERS WAY. AI TERNATELY AL LENNA LELY: WARWICK AVENUE, VICTORIA BUS TERMINUS, VANNONGATE ROAD, WESTERN FREEWAY, GLIDE OFF WESTERN FREEWAY ONTO GARTH ROAD, WATERFALL ROAD, RANDLES ROAD, CLARE ROAD, PALMIET ROAD TERMINUS. NOTE: 1. ALL SERVICES ARE TO BE ROTATED ON WEEKLY BALLOTS 2. RANK MANAGERS TO BE APPOINTED ON MUTUAL AGREEMENT BETWEEN BUS OPERATORS. 3. THERE SHALL BE A COMMUNAL TIME TABLE. 3. THEF ROUTE PERSONS WHO HAVE ORGANISED THEMSELVES INTO A GROUP AND THEIR PERSONAL EFFECTS. FROM POINTS WITHIN A RADIUS OF 50 (FIFTY) KILOMETERS FROM DURBAN GENERAL POST OFFICE TO POINTS WITHIN AN AREA WITH A RADIUS OF 1420 (ONE THOUSAND FOUR HUNDRED AND TWENTY) KILOMETERS FROM DURBAN GENERAL POST OFFICE. SUBJECT TO THE EXPLICITE CONDITION THAT THE CONVEYANCE OF SUCH GROUP OF PERSONS MAY ONLY BE UNDERTAKEN IF THE SAME GROUP UNDERTAKE THE FORWARD JOURNEY AND THE RETURN JOURNEY AS A PARTY FOR THE EXCLUSIVE MUTUAL PURPOSE TO ATTEND ONE OR MORE OF THE FOLLOWING OCCASIONS:-(I) A WEDDING (II) A FUNERAL (III) A BELIGIOUS GATHERING (IV) A SPORTS MEETING EITHER AS COMPETITORS OR AS SPECTATOR
 (V) A PICNIC OR ANY OTHER SIMILAR FORM OF ORGANISED AMUSEMENTS OR RECREATION. BOUTE EXISTING ROUTE TO POINT ROAD/SOLDIERS WAY/VICTORIA TERMINUS HIPPOMERE ROAD HIPPOMERE HOAD INWARD JOURNEY: THE TERMINUS AT KENNEDY ROAD, CLARE ESTATE THEN ALONG KENNEDY ROAD LEFT INTO UMGENI ROAD, MAIN ROAD 448 (R628) FREEWAY INTO QUARRY ROAD WEST, CLARE ROAD, RANDLES ROAD, INTO BRICKFIELD ROAD, JAN SMUTS HIGHWAY, WESTRIDGE OVER PASS BRIDGE, RAMSAY AVENUE, BEREAR ROAD NORTH, OLD DUTCH ROAD, ALICE STREET, OLD FORT ROAD, PRINCE ALFRED STREET, CATO STREET, WINDER STREET, POINT ROAD TO AUTHORISED TERMINUS AT THE END OF POINT ROAD NEAR SIGNAL ROAD. OUTWARD JOURNEY: FROM TERMINAL POINT AT END OF POINT ROAD NEAR SIGNAL ROAD ALONG POINT ROAD, BAY TERRACE, VICTORIA EMBANKMENT, STANGER STREET, ORDNANCE ROAD, LEOPOLD STREET, WARWICK AVENUE, VICTORIA BUS RANK, CANNONGATE ROAD, ALTERNATE WESTERN FREEWAY, GLIDE OFF THE WESTERN FREEWAY, BEREA ROAD, BEREA ROAD, BOL NOT NOT HIGHWAY, BRICKFILED ROAD, GARTH ROAD, WATERFALL ROAD, RANDLES ROAD, CLARE ROAD TO THETERMINUS AT KENNEDY ROAD. SPENCER ROAD INVARD JOURNEY: THE TERMINUS AT O'FLAHERTY ROAD, CLARE ROAD, RANDLES ROAD, BRICKFIELD ROAD, JUN SMUTS HIGHWAY, WESTRIDGE OVERPASS BRIDGE, RAMSAY AVENUE, BEREA ROAD NORTH, OLD DUTCH ROAD, ALICE STREET, OLD FORT ROAD, PRINCE ALFRED STREET, CATO STREET, WINDER STREET, POINT ROAD TO AUTHORISED TERMINUS AT END OF POINT ROAD NEAR SIGNAL ROAD. OUTWARD JOURNEY: FROM TERMINAL POINT AT END OF POINT ROAD NEAR SIGNAL ROAD ALONG POINT ROAD, BAY TERRACE, VICTORIA EMBANKMENT, STANGER STREET, ORDNANCE ROAD, LEOPOLD STREET, WARWICK AVENUE, VICTORIA BUS RANK, CANNONGATE ROAD ALTERNATIVE – WESTERN FREEWAY GLIDE OFF WESTERN FREEWAY, BEREA ROAD, BEREA ROAD SOUTH, JAN SMUTS HIGHWAY, BRICKFIELD ROAD, GARTH ROAD, WATERFALL ROAD, RANDLES ROAD, CLARE ROAD, SPENCER ROAD, QUARRY ROAD WEST, O'FLAHERTY TERMINUS. ALPINE ROAD ALFINE HOAD INWARD JOURNEY: THE TERMINUS AT EAST SIDE OF ALPINE ROAD NEAR ITS JUNCTION WITH QUARRY ROAD EAST THEN ALONG ALPINE ROAD, BRICKFIELD ROAD, JAN SMUTS HIGHWAY, WESTRIDGE OVERPASS BRIDGE, RAMSAY AVENUE, BEREA ROAD NORTH, OLD DUTCH ROAD, ALICE STREET, OLD FORT ROAD, PRINCE ALFRED STREET, CATO STREET, WINDER STREET, POINT ROAD TO AUTHORISED TERMINUS AT END OF POINT ROAD NEAR SIGNAL ROAD. OUTWARD JOURNEY: THE TERMINAL POINT AT THE END OF POINT ROAD NEAR SIGNAL ROAD, ALONG POINT ROAD, BAY TERRACE, VICTORIA EMBANKMENT, STANGER STREET, ORDNANCE ROAD, LEOPOLD STREET, WARWICK AVENUE, VICTORIA BUS RANK, CANNONGATE ROAD, ALTERNATE WESTERN FREEWAY, GLIDE OFF WESTERN FREEWAY, BEREA ROAD, BEREA ROAD SOUTH, JAN SMUTS HIGHWAY, BRICKFIELD ROAD, ALPINE ROAD, UMGENI ROAD, QUARRY ROAD EAST TERMINUS AT ALPINE ROAD. HARBOTTLE ROAD INWARD JOURNEY THE TERMINUS AT HARBOTTLE ROAD, CENTRE STREET CORNER, THEN ALONG HARBOTTLE ROAD WEST ROAD, CRESCENT STREET, BRICKFIELD ROAD, JAN SMUTS HIGHWAY, WESTRIDGE OVERPASS BRIDGE, RAMSAY AVENUE, BEREA ROAD NORTH, OLD DUTCH ROAD, ALICE STREET, OLD FORT ROAD, PRINCE ALFRED STREET, CATO STREET, WINDER STREET, POINT ROAD TO AUTHORISED TERMINUS AT THE END OF POINT NEAR SIGNAL ROAD. OUTWARD: FROM TERMINAL POINT AT THE END OF POINT ROAD NEAR SIGNAL ROAD, ALONG POINT ROAD, BAY TERRACEM VICTORIA EMBANKMENT, STANGER STREET, ORDNANCE ROAD, LEOPOLD STREET, WARWICK AVENUE, VICTORIA BUS RANK, CANNONGATE ROAD, ALTERNATE WESTERN FREEWAY, BEREA RAOD, BEREA ROAD SOUTH, JAN SMUTS HIGHWAY, BRICKFIELD ROAD, CRESCENT STREET, CENTRE STREET, HARBOTTLE ROAD TERMINUS. ROUTE HIPPOMERE ROAD INWARD JOURNEY THE TERMINUS AT KENNEDY ROAD, CLARE ESTATE, THEN ALOG KENNEDY ROAD, UMGENI ROAD, MAIN ROAD 448 (628). FREEWAY INTO QUARRY ROAD WEST, CLARE ROAD, RANDLES ROAD, BRICKFIELD ROAD, JAN SMUTS HIGHWAY, WESTRIDGE OVERPASS BRIDGE, RAMSAY AVENUE, BEREA HOAD WEST, CLARE HOAD, HANDLES HOAD, BHICKFIELD HOAD, JAN SMUTS HIGHWAY, WESTHIDGE OVERPASS BHIDGE, RAMSAY AVENUE, BEHE ROAD NORTH, OLD DUTCH ROAD, ALICE STREET, MARKET ROAD, VICTORIA BUS RANK. OUTWARD JOURNEY: FROM VICTORIA BUS RANK, CANONGATE ROAD, ALTERNATE WESTERN FREEWAY GLIDE OFF WESTERN FREEWAY BEREA ROAD, BEREA ROAD SOUTH, JAN SMUTS HIGHWAY, BRICKFIELD ROAD, GARTH ROAD, WATERFALL ROAD, RANDLES ROAD, CLARE ROAD, TO TERMINUS AT KENNEDY ROAD. SPENCER BOAD INWARD JOURNEY: THE TERMINUS O'FLAHERTY ROAD, CLARE ROAD, RANDLES ROAD, BRICKFIELD ROAD, JAN SMUTS HIGHWAY, WESTRIDGE OVERPASS BRIDGE, RAMSAY AVENUE, BEREA ROAD NORTH, OLD DUTCH ROAD, ALICE STREET, MARKET ROAD, VICTORIA BUS RANK OUTWARD JOURNEY: FROM VICTORIA ROAD BUS RANK, CANONGATE ROAD, ALTERNATE WESTERN FREEWAY GLIDE OFF WESTERN FREEWAY, BEREA ROAD, BEREA ROAD SOUTH, JAN SMUTS HIGHWAY, BRICKFIELD ROAD, GARTH ROAD, WATERFALL ROAD, RANDLES ROAD, CLARE ROAD, SPENCER ROAD, QUARRY ROAD WEST, O'FLAHERTY ROAD TERMINUS. API INF BOAD APLINE ROAD INWARD JOURNEY: THE TERMINUSAT EAST SIDE OF ALPINE ROAD, NEAR ITS JUNCTION WITH QUARRY ROAD EAST THEN ALONG ALPINE ROAD, BRICKFIELD ROAD, JAN SMUTS HIGHWAY, WESTRIDGE OVERPASS BRIDGE, RAMSAY AVENUE, BEREA ROAD NORTH, OLD DUTCH ROAD, ALICE STREET, MARKET ROAD, VICTORIA BUS RANK. OUTWARD JOURNEY FROM VICTORIA ROAD BUS RANK, CANONGATE ROAD ALTERNATE WESTERN FREEWAY GLIDE OFF WESTERN FREEWAY, BEREA ROAD, BEREA



transport

Department: Transport

GAZETTE

LGKZNG18-2020-DEC

REGION: ALL Province of KwaZulu-Natal ROAD SOUTH, JAN SMUTS HIGHWAY, BRICKFILED OAD, ALPINE ROAD, UMGENI ROAD, QUARRY ROAD EAST, TERMINUS AT ALPINE ROAD. HARNOTTLE ROAD INWARD JOURNEY THE TERMINUS AT HARBOTTLE ROAD, CENTRE CORNER, THEN ALONG HARBOTTLE ROAD, WEST ROAD, CRESCENT STREET, BRICKFIELD ROAD, JAN SMUTS HIGHWAY, WESTRDIGE OVERPASS BRIDGE, RAMSAY AVENUE, BEREA ROAD NORTH, OLD DUTCH ROAD, ALICE STREET, MARKET ROAD, VICTORIA BUS RANK. VIOTOTILE DOS ITALINA. OUTWARD JOURNEY: FROM VICTORIA BUS RANK, CANONGATE ROAD, ALTERNATE WESTERN FREEWAY GLIDE OFF WESTERN FEEWAY, BEREA ROAD, BEREA ROAD SOUTH, JAN SMUTS HIGHWAY, BRICKFIELD ROAD, CRESCENT STREET, CENTRE STREET, HARBOTTLE ROAD TERMINUS. HIPPOMERE ROAD THE TERMINUS KENNEDY ROAD, CLARE ESTATE THEN ALONG KENNEDY ROAD, UMGENI ROAD, MAIN ROAD 448 (628) FREEWAY INTO QUARRY ROAD WEST, CLARE ROAD, RANDLES ROAD, BRICKFIELD ROAD, JAN SMUTS HIGHWAY, WESTRIDGE OVERPASS BRIDGE, RAMSAY AVENUE, BEREA ROAD NORTH, OLD DUTCH ROAD, ALICE STREET, SOLDIERS WAY, SOLDIERS WAY BUS RANK. NOR H, OLD DUTCH HOAD, ALICE STREET, SOLDIERS WAY, SOLDIERS WAY BUS HANK. OUTWARD JOURNEY: FROM SOLDIERS WAY BUS RANK, FIELD STREET, LEOPOLD STREET, CANONGATE RAOD ALTERNATE WESTERN FREEWAY GLIDE OFF WESTERN FREEWAY, BEREA ROAD, BEREA ROAD SOUTH, JAN SMUTS HIGHWAY, BRICKFIELD ROAD, AGRTH ROAD, WATERFALL ROAD, RANDLES ROAD, CLARE ROAD TO TERMINUS AT KENNEDY ROAD. SPENCER ROAD____ INWARD JOURNEY: THE TERMINUS AT O'FLAHERTY ROAD, CLARE ROAD, RANDLES ROAD, BRICKFIELD ROAD, JAN SMUTS HIGHWAY, WESTRDIGE OVERPASS BRIDGE, RAMSAY AVENUE, BEREA ROAD NORTH, OLD DUTCH ROAD, ALICE STREET, SOLDIERS WAY BUS RANK. HAMSAY AVENUE, BEREA ROAD NORTH, OLD DUTCH HOAD, ALICE STREET, SOLDIERS WAY BUS HANK. OUTWARD JOURNEY: FROM SOLDIERS WAY BUS RANK, FIELD STREET, LEOPOLD STREET, CANONGATE ROAD, ALTERNATE WESTERN FREEWAY, GLIDE OFF WESTERN FREEWAY, BEREA ROAD, BEREA ROAD SOUTH, JAN SMUTS HIGHWAY, BRICKFIELD ROAD, GARTH ROAD, WATERFALL ROAD, RANDLES ROAD, CLARE ROAD, SPENCER ROAD, QUARRY ROAD WEST, O'FLAHERTY ROAD TERMINUS. ALPINE ROAD ALL INCE INCE INWARD JOURNEY: THE TERMINUS AT EAST SIDE OF ALPINE ROAD NEAR ITS JUNCTION WITH QUARRY ROAD EAST THE ALONG ALPINE ROAD, BRICKFIELD ROAD, JAN SMUTS HIGHWAY, WESTRIDGE OVERPASS BRIDGE, RAMSAY AVENUE, BEREA ROAD NORTH, OLD DUTCH ROAD, ALICE STREET, SOLDIERS WAY, SOLDIERS WAY BUS RANK. OUTWARD JOURNEY: FROM SOLDIERS WAY BUS RANK, FIELD STREET, LEOPOLD STREET, CANONGATE ROAD, ALTERNATE WESTERN FREEWAY GLIDE OFF WESTERN FREEWAY, BEREA ROAD, BEREA ROAD SOUTH, JAN SMUTS HIGHWAY, BRICKFIELD ROAD, ALPINE ROAD, UMGENI ROAD, QUARRY ROAD EAST TERMINUS AT ALPINE ROAD. HARBOTTLE ROAD THE TERMINUS AT HARBOTTLE ROAD, CENTRE STREET CORNER, THEN ALONG HARBOTTLE ROAD, WEST ROAD, CRESCENT STREET, BRICKFIELD ROAD, JAN SMUTS HIGHWAY, WESTRIDGE OVERPASS BRIDGE, RAMSAY AVENUE, BEREA ROAD NORTH, OLD DUTCH ROAD, ALICE STREET, SOLDIERS WAY, SOLDIERS WAY BUS RANK. OUTWARD JOURNEY FROM SOLINE 1. FROM SOLIERS WAY BUS RANK, FIELD ROAD, LEOPOLD STREET, CANONGATE ROAD, ALTERNATE WESTERN FREEWAY GLIDE OFF WESTERN FREEWAY, BEREA ROAD, BEREA ROAD SOUTH, JAN SMUTS HIGHWAY, BRICKFIELD ROAD, CRESCENT STREET, CENTRE STREET, HARBOTTLE ROAD TERMINUS. HIPPOMERE ROAD INWARD JOURNEY: THE TERMINUS AT KENNEDY ROAD, CLARE ESTATE, THEN ALONG KENNEDY ROAD, UMGENI ROAD, MAIN ROAD 448 (R628) FREEWAY INTO QUARRY ROAD WEST, CLARE ROAD, RANDLES ROAD, BRICKFIELD ROAD, JAN SMUTS HIGHWAY, WESTRIDGE OVERPASS BRIDGE, RAMSAY AVENUE, BEREA ROAD NORTH, OLD DUTCH ROAD, ALICE STREET, SOLDIERS WAY, SOLDIERS WAY BUS RANK, FIELD STREET, OLD FORT ROAD, PRINCE ALFRED STREET, CATO STREET, WINDER STREET, POINT ROAD TO AUTHORISED TERMINUS AT THE END OF POINT ROAD NEAR SIGNAL ROAD. OUTWARD JOURNEY: SPENCER ROAD, CLARE ROAD, CLARE ROAD TO TERMINUS AT KENNEDY ROAD. SPENCER HOAD INWARD JOURNEY: THE TERMINUS AT O'FLAHERTY ROAD, CLARE ROAD, RANDLES ROAD, BRICKFIELD ROAD, JAN SMUTS HIGHWAY, WESTRIDGE OVERPASS BRIDGE, RAMSAY AVENUE, BEREA ROAD NORTH, OLD DUTCH ROAD, ALICE STREET, SOLDIERS WAY, SOLDIERS WAY BUS RANK, FIELD STREET, OLD FORT ROAD, PRINCE ALFRED STREET, CATO STREET, WINDER STREET, POINT ROAD TO AUTHORISED TERMINUS AT END OF POINT ROAD NEAR SIGNAL ROAD. OUTWARD JOURNEY FROM TERMINAL POINT AT END OF POINT ROAD NEAR SIGNAL ROAD, ALONG POINT ROAD, BAY TERRACE, VICTORIA EMBANKMENT, STANGER STREET, ORDNANCE ROAD, SOLDIERS WAY, SOLDIERS WAY BUS RANK, FIELD STREET, LEOPOLD STREET, CANONGATE ROAD, ALTERNATE WESTERN FREEWAY GLIDE OFF WESTERN FREEWAY, BEREA ROAD, BEREA ROAD SOUTH, JAN SMUTS HIGHWAY, BRICKFIELD ROAD, GARTH ROAD, WATERFALL ROAD, RANDLES ROAD, CLARE ROAD, SPENCER ROAD, QUARRY ROAD WEST, O'FLAHERTY ROAD TERMINUS. ALPINE ROAD ALPINE HOAD INWARD JOURNEY: THE TERMINUS EAST SIDE OF ALPINE ROAD NEAR ITS JUNCTION WITH QUARRY ROAD EAST THEN ALONG ALPINE ROAD, BRICKFIELD ROAD, JAN SMUTS HIGHWAY, WESTRIDGE OVERPASS BRIDGE, RAMSAY AVENUE, BEREA ROAD NORTH, OLD DUTCH ROAD, ALICE STREET, SOLDIERS WAY, SOLDIERS WAY BUS RANK, FIELD STREET, OLD FORT ROAD, PRINCE ALFRED STREET, CATO STREET, WINDER STREET, POINT ROAD TO AUTHORISED TERMINUS AT END OF POINT ROAD NEAR SIGNAL ROAD. AUTHORISED TERMINUS AT END OF POINT ROAD NEAR SIGNAL ROAD. OUTWARD JOURNEY: THE TERMINAL POINT AT THE END OF POINT ROAD NEAR SIGNAL ROAD, ALONG POINT ROAD, BAY TERRACE, VICTORIA EMBANKMENT, STANGER STREET, ORDNANCE ROAD, SOLDIERS WAY, SOLDIERS WAY BUS RANK, FIELD STREET, LEOPOLD STREET, CANONGATE ROAD, ALTERNATE WESTERN FREEWAY, GLIDE OFF WESTERN FREEWAY, BEREA ROAD, BEREA ROAD SOUTH, JAN SMUTS HIGHWAY, BRICKFIELD ROAD, ALPINE ROAD, UMBERNI ROAD, QUARRY ROAD EAST TERMINUS AT ALPINE ROAD. HARBOTTLE ROAD INWARD JOURNEY: THE TERMINUS AT HARBOTTLE ROAD, CENTRE STREET CORNER, THEN ALONG HARBOTTLE ROAD, WEST ROAD, CRESCENT STREET, BRICKFIELD ROAD, JAN SMUTS HIGHWAY, WESTRDIGE OVERPASS BRIDGE, RAMSAY AVENUE, BEREA ROAD NORTH, OLD DUTCH ROAD, ALICE STREET, SOLDIERS WAY, SOLDIERS WAY BUS RANK, FIELD STREET, OLD FORT ROAD, PRINCE ALFRED STREET, CATO STREET, WINDER STREET, POINT ROAD TO AUTHORISED TERMINUS AT END OF POINT ROAD NEAR SIGNAL ROAD. OUTWARD JOURNEY: FROM TERMINAL POINT AT THE END OF POINT ROAD NEAR SIGNAL ROAD ALONG POINT ROAD, BAY TERRACE, VICTORIA EMBANKMENT, STANGER

STREET, ORDNANCE ROAD, SOLDIERS WAY, SOLDIERS WAY BUS RANK, FIELD STREET, LEOPOLD STREET, CANONGATE ROAD, ALTERNATE WESTERN FREEWAY GLIDE OF WESTERN FREEWAY, BEREA ROAD, BEREA ROAD SOUTH, JAN SMUTS HIGHWAY, BRICKFIELD ROAD, CRESCENT STREET, CENTRE STREET, TERMINUS AT HARBOTTLE ROAD. NOTE

ALL SERVICES ARE TO BE ROTATED ON WEEKLY BALLOTS.
 RANK MANAGERS TO BE APPOINTED ON MUTUAL AGREEMENT BETWEEN BUS OPERATORS.
 THERE SHALL BE A COMMUNAL TIME TABLE.

transport GAZETTE Department: LGKZNG18-2020-DEC Transport **REGION: ALL** Province of KwaZulu-Natal BOUTE POINT ROAD/SOMTSEU ROAD/VICTORIA TERMINUS EXISTING ROUTE HIPPOMERE INITFOMERE INWARD JOURNEY: THE TERMINUS AT KENNEDY ROAD, CLARE ESTATE ALONG KENNEDY ROAD, UMGENI ROAD, MAIN ROAD 448 (R628) FREEWAY INTO QUARRY ROAD WEST, CLARE ROAD, RANDLES ROAD, GLIDE INTO FREEWAY, FREEWAY GLIDE OFF ONTO RAMSAY AVENUE, BERE ROAD NORTH, OLD DUTCH ROAD, ALICE STREET, OLD FORT ROAD, NMR AVENUE, SOMTSEU ROAD (STANGER STREET), PRINCE ALFRED STREET, CATO STREET, WINDER STREET, POINT ROAD TO AUTHORISED TERMINUS AT END OF POINT ROAD NEAR SIGNAL ROAD OUTWARD JOURNEY: FROM TERMINAL POINT AT END OF POINT ROAD NEAR SIGNAL ROAD, ALONG BAY TERACE, VICTORIA EMBANKMENT, STANGER STREET, SOMTSEU RAOD, NMR AVENUE, WALNUT ROAD, ORDNANCE ROAD, LEOPOLD STREET, WARWICK AVENUE, VICTORIA BUS RANK, CANONGATE ROAD, WESTERN FREEWAY GLIDE OFF WESTERN FREEWAY ONTO GARTH ROAD, WATERFALL ROAD, RANDLES ROAD, CLARE ROAD TO TERMINUS AT KENNEDY BOAD HOAD. SPENCER ROAD INWARD JOURNEY: THE TERMINUS AT O'FLAHERTY ROAD, CLARE ROAD, RANDLES ROAD, GLIDE INTO FREEWAY, FREEWAY GLIDE OFF FREEWAY ONTO RAMSAY AVENUE, BEREA ROAD NORTH, OLD DUTCH ROAD, ALICE STREET, OLD FORT ROAD, NMR AVENUE, SOMTSEU ROAD, (STANGER STREET) PRINCE ALFRED STREET, CATO STREET, WINDER STREET, POINT ROAD TO AUTHORISED TERMINUS AT END OF POINT ROAD NEAR SIGNAL ROAD. ALFHED STREET, CATO STREET, WINDER STREET, POINT ROAD TO AUTHORISED TERMINUS AT END OF POINT ROAD NEAR SIGNAL ROAD. OUTWARD JOURNEY: THE TERMINAL POINT AT THE END OF POINT ROAD NEAR SIGNAL ROAD, ALONG BAY TERRACE, VICTORIA EMBANKMENT, STANGER STREET, SOMTSEU ROAD, NMR AVENUE, WALNUT ROAD, ORDNANCE ROAD, SOLDIERS WAY, SOLDIERS WAY BUS RANK, FIELD STREET, EOPOLD STREET, WARWICK AVENUE, VICTORIA BUS TERMINUS, CANINGATE ROAD, WESTERN FREEWAY GLIDE OFF WESTERN FREEWAY ONTO GARTH ROAD, WATERFALL ROAD, RANDLES ROAD, CLARE ROAD, SPENCER ROAD, QUARRY ROAD WEST, O'FLAHERTY ROAD TERMINUS. ALPINE ROAD THE TRANSPORT OF A LEVEL OF ALPINE ROAD NEAR EAST JUNCTION WITH QUARRY ROAD EAST THEN ALONG ALPINE ROAD, BRICKFIELD ROAD, THE TERMINUS AT EAST SIDE OF ALPINE ROAD NEAR EAST JUNCTION WITH QUARRY ROAD EAST THEN ALONG ALPINE ROAD, BRICKFIELD ROAD, RANDLES ROAD, GLIDE INTO FREEWAY, FREEWAY THEN GLIDE ONTO RAMSAY AVENUE, BEREA ROAD NORTH, OLD DUTCH ROAD, ALICE STREET, OLD FORT ROAD, NMR AVENUE, SOMTSEU ROAD (STANGER STREET), PRINCE ALFRED STREET, CATO STREET, WINDER STREET, POINT ROAD TO AUTHORISED TERMINUS AT END OF POINT ROAD NEAR SIGNAL ROAD. AUTHORISED TERMINUS AT END OF POINT ROAD NEAR SIGNAL ROAD. OUTWARD JOURNEY: THE TERMINAL POINT AT THE END OF POINT ROAD NEAR SIGNAL ROAD ALONG POINT ROAD, BAY TERRACE, VICTORIA EMBANKMENT, STANGER STREET, SOMTSEU ROAD, NMR AVENUE, WALNUT ROAD, ORDNANCE ROAD, LEOPOLD STREET, CANONGATE ROAD, WESTERN FREEWAY, GLIFE OFF WESTERN FREEWAY ONTO BRICKFIELD ROAD, ALPINE ROAD, QUARRY ROAD EAST, TERMINUS AT ALPINE ROAD. HARBOTTLE ROAD INWARD JOURNEY: THE TERMINUS AT HARBOTTLE ROAD, CENTRE STREET CORNER, THEN ALONG HARBOTTLE ROAD, WEST ROAD, CRESCENT STREET, BRICKFIELD ROAD, RANDLES ROAD, GLIDE INTO FREEWAY, FREEWAY THEN GLIDE ONTO RAMSAY AVENUE, BEREA ROAD NORTH, OLD DUTCH ROAD, ALICE STREET, OLD FORT ROAD, NMR AVENUE, SOMTSEU ROAD (STANGER STREET), PRINCE ALFRED STREET, CATO STREET, WINDER STREET, POINT ROAD TO AUTHORISED TERMINUS AT END OF POINT ROAD NEAR SIGNAL ROAD. OUTWARD JOURNEY: THE TERMINUS POINT AT THE END OF POINT ROAD NEAR SIGNAL ROAD, ALONG POINT ROAD, BAY TERRACE, VICTORIA EMBANKMENT, STANGER STREET, SOMTSEU ROAD, NMR AVENUE, WALNUT ROAD, ORDNANCE ROAD, LEOPOLD STREET, WARWICK AVENUE, VICTORIA BUS TERMINUS, CANINGATE ROAD, WESTERN FREEWAY GLIDE OFF WESTERN FREEWAY ONTO BRICKFIELD ROAD, CRESCENT STREET, CENTRE STREET, HARBOTTLE ROAD TERMINUS. POINT ROAD/SOMTSEU ROAD, SOLDIERS WAY TERMINUS EXISTING ROUTE HIPPOMERE ROAD INITPOMERE ROAD INWARD JOURNEY: THE TERMINUS AT KENNEDY ROAD, CLARE ESTATE, THEN ALONG KENNEDY ROAD, UMGENI ROAD, MAIN ROAD 448 (R628) FREEWAY INTO QUARRY ROAD WEST, CLARE ROAD, RANDLES ROAD, GLIDE INTO FREEWAY, FREEWAY GLIDE INTO RAMSAY AVENUE, BEREA ROAD NORTH, OLD DUTCH ROAD, ALICE STREET, OLD FORT ROAD, SOLDIERS WAY, SOLDIERS WAY BUS RANK, FIELD STREET, ALBERT STREET, OLD FORT ROAD, NMR AVENUE, SOMTSEU ROAD, (STANGER STREET) PRINCE ALFRED STREET, CATO STREET, WINDER STREET, POINT ROAD TO AUTHORISED TERMINUS AT THE END OF POINT ROAD NEAR SIGNAL ROAD. AT THE END OF POINT ROAD NEAR SIGNAL ROAD. OUTWARD JOURNEY: THE TERMINAL POINT AT THE END OF POINT ROAD NEAR SIGNAL ROAD, ALONG POINT ROAD, BAY TERRACE, VICTORIA EMBANKEMENT, STANGER STREET, SOMTSEU ROAD, NMR AVENUE, WALNUT ROAD, ORDNANCE ROAD, SOLDIERS WAY, SOLDIERS WAY BUS RANK, FILED STREET, LEOPOLD STREET, CANONGATE ROAD, WESTERN FREEWAY GLIDE OFF WESTERN FREEWAY ONTO GART ROAD, WATERFALL ROAD, RANDLES ROAD, CLARE ROAD TO TERMINUS AT KENNEDY ROAD. SPENCER ROAD INWARD JOURNEY: THE TERMINUS AT O'FLAHERTY ROAD, CLARE ROAD, RANDLES ROAD, GLIDE INTO FREEWAY, FREEWAY, GLIDE ONTO RAMSAY AVENUE, BEREA ROAD NORTH, OLD DUTCH ROAD, ALICE STREET, OLD FORT ROAD, SOLDIERS WAY, SOLDIERS WAY BUS RANK, FIELD STREET, ALBERT STREET, OLD FORT ROAD, NMR AVENUE, SOMTSEU ROAD, (STANGER STREET), PRINCE ALFRED STREET, CATO STREET, WINDER STREET, POINT ROAD TO AUTHORISED TERMINUS AT END OF POINT ROAD NEAR SIGNAL ROAD. OUTWARD JOURNEY: THE TERMINAL POINT AT THE END OF POINT ROAD NEAR SIGNAL ROAD, ALONG POINT ROAD, BAY TERRACE, VICTORIA EMBANKMENT, STANGER STREET, SOMTSEU ROAD, MMR AVENUE, WALNUT ROAD, ORDNANCE ROAD, SOLDIERS WAY, SOLDIERS WAY BUS RANK, FIELD STREET, LEOPOLD STREET, CANONGATE ROAD, WESTERN FREEWAY, GLIDE OFF WESTERN FREEWAY ONTO GARTH ROAD, WATERFALL ROAD, RANDLES ROAD, CLARE ROAD, CLARE ROAD, SPENCER ROAD, QUARRY ROAD WEST, O'FLAHERTY ROAD TERMINUS. THE TERMINUS AT O'FLAHERTY ROAD. CLARE ROAD. RANDLES ROAD. GLIDE INTO FREEWAY. FREEWAY. GLIDE ONTO RAMSAY AVENUE. BEREA ALPINE ROAD INWARD JOURNEY INWARD JOURNEY: THE TERMINUS AT EAST SIDE OF ALPINE ROAD NEAR ITS JUNCTION WITH QUARRY ROAD EAST, ALONG ALPINE ROAD, BRICKFIELD ROAD, RANDLES ROAD, GLIDE INTO FREEWAY, FREEWAY GLIDE ONTO RAMSAY AVENUE, BEREA ROAD NORTH, OLD DUTCH ROAD, ALICE STREET, OLD FORT ROAD, SOLDIERS WAY, SOLDIERS WAY BUS RANK, FIELD STREET, ALBERT STREET, OLD FORT ROAD, NMR AVENUE, SOMTSEU ROAD, (STANGER STREET) PRINCE ALFRED STREET, CATO STREET, WINDER STREET, POINT ROAD TO AUTHORISED TERMINUS AT END OF POINT ROAD NEAR SIGNAL ROAD. OUTWARD JOURNEY: THE TERMINAL POINT AT THE END OF POINT ROAD NEAR SIGNAL ROAD, ALONG POINT ROAD, BAY TERRACE, VICTORIA EMBANKMENT, STANGER STREET, SOMTSEU ROAD, NMR AVENUE, WALNUT ROAD, ORDNANCE ROAD, SOLDIERS WAY, SOLDIERS WAY BUS RANK, FIELD STREET, LEOPOLE STREET, CANONGATE ROAD, WESTERN FREEWAY, GLIDE OF WESTERN FREEWAY ONTO BRICKFIELD ROAD, ALPINE ROAD, QUARRY ROAD EAST TERMINUS AT ALPINE ROAD. HARBOTTLE ROAD INWARD JOURNEY INWARD JOURNEY: THE TERMINUS AT HARBOTTLE ROAD, CENTRE STREET CORNER THEN ALONG HARBOTTLE ROAD, WEST ROAD, CRESCENT STREET, BRICKFIELD ROAD, RANDLES ROAD, GLIDE INTO FREEWAY, FREEWAY GLIDE ONTO RAMSAY AVENUE, BEREA ROAD NORTH, OLD DUTCH ROAD, ALICE STREET, OLD FORT ROAD, SOLDIERS WAY BUS RANK, FIELD STREET, ALBERT STREET, OLD FORT ROAD, NMR AVENUE, SOMTSEU ROAD, STANGER STREET, PRINCE ALFRED STREET, CATO STREET, WINDER STREET, POINT ROAD TO AUTHORISED TERMINUS AT END OF POINT ROAD NEAR SIGNAL ROAD. OUTWARD JOURNEY: THE TERMINAL POINT AT END OF POINT ROAD NEAR SIGNAL ROAD, ALONG POINT ROAD, BAY TERRACE, VICTORIA EMBANKMENT, STANGER STREET, SOMTSEU ROAD, NMR AVENUE, WALNUT ROAD, ORDNANCE ROAD, SOLDIERS WAY, SOLDIERS WAY BUS RANK, FIELD STREET, LEOPOLD STREET, CANONGATE ROAD, WESTERFN FREEWAY GLIDE OFF WESTERN FREEWAY ONTO BRICKFIELD ROAD, CRESCENT STREET, CENTRE STREET, HARBOTTLE ROAD.

Printed by and obtainable from the Government Printer, Bosman Street, Private Bag X85, Pretoria, 0001. Contact Centre Tel: 012-748 6200. eMail: info.egazette@gpw.gov.za Publications: Tel: (012) 748 6053, 748 6061, 748 6065