

Vol: 15

# KwaZulu-Natal Province KwaZulu-Natal Province Isifundazwe saKwaZulu-Natali

# Provincial Gazette • Provinsiale Koerant • Igazethi Yesifundazwe

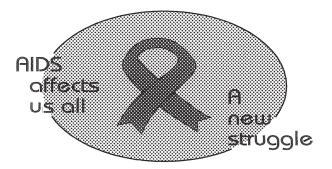
(Registered at the post office as a newspaper) • (As 'n nuusblad by die poskantoor geregistreer) (Irejistiwee njengephephandaba eposihhovisi)

**PIETERMARITZBURG** 

1 JULY 2021 1 JULIE 2021

Part 1 of 3

# We all have the power to prevent AIDS



Prevention is the cure

AIDS HEIPUNE

No: 2301

0800 012 322

DEPARTMENT OF HEALTH

N.B. The Government Printing Works will not be held responsible for the quality of "Hard Copies" or "Electronic Files" submitted for publication purposes





## **IMPORTANT NOTICE:**

THE GOVERNMENT PRINTING WORKS WILL NOT BE HELD RESPONSIBLE FOR ANY ERRORS THAT MIGHT OCCUR DUE TO THE SUBMISSION OF INCOMPLETE / INCORRECT / ILLEGIBLE COPY.

No future queries will be handled in connection with the above.

### Contents

	Ga	zette	Page
No.		Vo.	No.
	PROVINCIAL NOTICES • PROVINSIALE KENNISGEWINGS		
66	Road Carrier Permits: KwaZulu-Natal	2301	3
	MUNICIPAL NOTICES • MUNISIPALE KENNISGEWINGS		
41	Local Government: Municipal Property Rates Act, 2004: Dannhauser Municipality: Resolution levying property rates in terms of section 14 of the Act	2301	153
48	Local Government: Municipal Property Rates Act, 2004: Template: Resolution levying property rates for the financial year 1 July 20XX to 30 June 20XX	2301	155
49	Local Government: Municipal Property Rates Act (6/2004): Ethekwini Municipality: Promulgation of resolution levying rates	2301	157
50	Government Municipal Property Rates Act, 2004: Msunduzi Municipality: Resolution in levying property rates for the financial year 1 July 2021 to 30 June 2022	2301	179
51	Local Government Municipal Property Rates Act (6/2004): Umuziwabantu Local Municipality: Public notice calling for inspection of supplementary valuation roll and lodging of objections	2301	182
52	Local Government: Municipal Property Rates Act, 2004: Umuziwabantu Local Municipality: Resolution levying property rates for the financial year 1 July 2021 to 30 June 2022	2301	183
53 54	Municipal Systems Act (32/2000): Umuziwabantu Municipality: Various by-laws Local Government: Municipal Systems Act (32/2000): Reviewed rules and orders of Umuziwabantu Municipal	2301	185
55	Council and Committees of the Council By-LawLocal Government: Municipal Property Rates Act (6/2004): Msinga Municipality: Public notice calling for	2301	202
	inspection of supplementary valuation roll No. 10 of 1 July 2020 to 30 April 2021 and lodging of objections	2301	268
56	Local Government: Municipal Property Rates Act, 2004: Maphumulo Local Municipality (KZN294): Resolution levying property rates for the financial year 1 July 2021 to 30 June 2022	2301	286
57	Local Government: Municipal Property Rates Act, 2004: Nongoma Municipality: Municipal Property Rates By- Law	2301	288



LGKZNG07-2021-MAY REGION: ALL

1)	Application Number: APP0127772	2)	Gazette Number: LGKZNG07-2021-MAY
3)	Applicant: EL MTHEMBU	4)	Applicant Address:
'	ID NO. 5310290688082 Association: MASIBAMBISANE TAXI OWNERS ASSOCIATION	•	PO BOX 77048 JOZINI
	ASSOCIATION INACIDANISIONNE TAXI OWNERS ASSOCIATION		KWAZULU- NATAL
			3969
5)	Existing Licence Holder: NOT APPLICABLE	6)	Existing Licence Holder Address:
'	ID NO. NOT APPLICABLE	-	NOT APPLICABLE
7)	Type of application: NEW OPERATING LICENCE	8)	Operating Licence Number: NOTAVAILABLE
9)	Vehicle Type: MINIBUS	10)	1 X 15 (SEATED) + 0 (STANDING)
11)	Region: UMKHANYAKUDE		
12.1	2100DX11008Z10129551 - MKUZE TO ULUNDI FROM MKUZE TAXI RANK TO ULUNDI TURN LEFT TO KLEBE ROAD, TURN RIC TURN RIGHT TO R66 TO ULUNDI, PICK AND DROP AND RETURN TO THE SAM	SHT TO E	EAGLE AVE, TURN RIGHT TO KINGFISHER CROSS N2 TO R618 E.
12.2	2100DX11008Z10129553 - MKUZE TO HLABISA		
	FROM MKUZE TAXI RANK TO HLABISA TAXI RANK TURN LEFT KLEBE ROAD I LEFT TO N2 TURN RIGHT TO P450 TURN LEFT TO P470 TURN LEFT TO P235/2 THE SAME ROUTE.	TURN RIG 2 TURN F	3HT TO EAGLE AVE TURN RIGHT TO KINGFISHER ROAD TURN RIGHT TO HLABISA TAXI RANK PICK AND DROP AND RETURN TO
12.3	2100DX11008Z10140246 - NDUMO TO JOHANNESBURG		
	TURN LEFT TO P443, TURN RIGHT TO D 1841 MANYISENI STRAIGHT TURN LE NKONKONI, TURN RIGHT TO N2 PONGOLA, PIET EMELO TURN RIGHT TO R23 BETHAL, TRICHARD, KINROSE DEVON SPRINGS, TURN RIGHT R51, PAUL KIL LEFT TO R21 TO BOKSBURG TURN RIGHT TO R29, OR N17 TO GERMANY TA: TURN LEFT RISSIK AND TURN RIGHT TO DEVILLIERS TO PARK CITY AND RETURN. TO HARRISON TURN LEFT TO DEVILLIERS TO PARK CITY AND RETURN.	3, TURN JGER HO KI RANK,	RIGHT TO R23, TURN LEFT TO MURRAY STREET, R29 TO DOFWEG, TURN LEFT TO VOORTREKKER TO BENONI RANK, TURN TURN TO LEFT PLANTATION STREET M2 TO JOHANNESBURG,
12.4	2100DX1205D010140236 - MKUZE TO GERMISTON		
	FROM MKUZE TAXI RANK, TURN LEFT KLEBE ROAD, TURN RIGHT EAGLE AV RETIEF, ERMELO TURN RIGHT R23, TURN LEFT MURRAY STREET R29 TO BE TURN LEFT TO VOORTREKKER, TO BENONI RANK TURN LEFT TO R21, OR R	THAL, T	RICHARD, KINROSS, LEANDRA R51 PAUL KRUGER, HOUFWEG
12.5	2100DX21004R10129555 - MKUZE TO MASHAVANE FROM MKUZE TAXI RANK TO MASHAVANE TURN LEFT TO KLEBE ROAD TUR TURN RIGHT TO P522 TURN LEFT TO P522 TURN LEFT TO P443 TURN RIGHT	N RIGHT D 1842 I	TO EAGLE AVE TURN RIGHT TO KINGFISHER TURN RIGHT TO N2 PICK AND DROP AND RETURN TO THE SAME ROUTE.
12.6	2100DX21004R10140243 - MKUZE TO DURBAN		
	FROM MKUZE TAXI RANK TURN RIGHT EAGLE ROAD, TURN LEFT N2, TURN F SHAKASKRAAL, TONGAAT, VERULAM, MOUNT EDGECOMBE, AVOCA TO DUF	RIGHT TO RBAN AN	D EMPANGENI, MTHUNZINI, GINGINDLOVU, STANGER, UMHLALI, D RETURN
12.7	2100DX2100DX00050601 - MKUZE TO MBAZWANE		
	FROM MKUZE TAXI RANK INTO P2-8 TURN RIGHT P236 TURN RIGHT P444 TU ON THE SAME ROUTES.	RN RIGH	IT TO P444 TO MBAZWANE AND RETURN BACK PICK AND DROP
12.8	2100DX2100DX00140224 - MKUZE TO BIVA		
	FROM MKUZE TAXI RANK TO BIVA TURN LEFT KLEBE ROAD TURN RIGHT EA TURN P522 TURN P449 TURN LEFT D9 TURN RIGHT D21 STRAIGHT TO BIVA I		
12.9	2100DX2100DX00140225 - MKUZE TO GOLELA FROM MKUZE TAXI RANK TO GOLELA TURN LEFT KLEBE ROAD, TURN RIGHTURN RIGHT TURN RIGHT TO GOLELA PICK AND DROP OFF AND RETURN ON THE SAME I	T TO EAC	BLE TURN AVE, TURN RIGHT TO KINGFISHER, TURN RIGHT N2,
12.10	2100DX2100DX00140227 - MKUZE TO MABUYAKHULU		
	FROM MKUZE TAXI RANK, TURN LEFT KLEBE ROAD, TURN RIGHT EAGLE AV LEFT P443 TO MABUYAKHULU AND RETURN ON THE SAME ROUTE.	E TURN,	RIGHT KINGFISHER TURN RIGHT, N2 TURN RIGHT P522, TURN
12.11	2100DX2100DX00140229 - MKUZE TO MABIBI		
	FROM MKUZE TAXI RANK, TURN LEFT KLEBE ROAD TURN RIGHT EAGLE AVE P444 TURN LEFT TO R22 TURN RIGHT TO D1850 TO MABIBI PICK AND DROP		
12.12	2100DX2100DX00140230 - MKUZE TO EBUHLENI FROM MKUZE TAXI RANK TO EBUHLENI TURN LEFT KLEBE ROAD TURN RIGI D180 TURN RIGHT TOD240 TURN RIGHT D1812 PICK AND DROP AND RETURI		
12.13	2100DX2100DX00140232 - MKUZE TO MANABA FROM MKUZE TAXI RANK, TURN LEFT KLEBE ROAD, TURN RIGHT EAGLE AV TO P444, TURN LEFT D1882, PICK AND DROP AND RETURN ON THE SAME RO		LEFT KINGFISHER, TURN LEFT P2-8 TURN TO P236, TURN RIGHT
12.14	2100DX2100DX00140233 - MKUZE TO EMKHONJENI		
	FROM MKUZE TAXI RANK TO EMKHONJENI, TURN LEFT KLEBE ROAD, TURN RIGHT P522, TURN RIGHT P449, 7KM PICK AND DROP AND RETURN ON THE		
12.15	2100DX2100DX00140234 - MKUZE TO EKUKHANYENI		
	FROM MKUZE TAXI RANK, TURN LEFT KLEBE ROAD, TURN RIGHT EAGLE AV LEFT P443 TO BHAMBANANA, TURN RIGHT P443D1842, PICK AND DROP AND		



# GAZETTE LGKZNG07-2021-MAY REGION: ALL

12.16	2100DX2100DX00140237 - MKUZE TO NQUTSHINI			
	MKUZE TAXI RANK TO NQUTSHINI TURN LEFT KLEBE, TURN RIGHT EAGLE AVE, TURN RIGHT KINGFISHER, TURN LEFT N2 TURN, R22 TURN RIGHT D675, PICK AND DROP AND RETURN ON THE SAME ROUTE			
12.17	2100DX2100DX00140242 - MKUZE TO EKUHLEHLENI FROM MKUZE TAXI RANK TO EKUHLEHLENI MKUZE N2, TURN RIGHT P522, BHAMBANANA TURN P443 TO D1841 TURN LEFT TO D1911, EKUHLEHLENI CLINIC AND PICK AND DROP OFF ON THE SAME ROUTES.			
12.18	2100DX2100JU10140226 - MKUZE TO STANGER FROM MKUZE TAXI RANK TO STANGER TURN LEFT KLEBE ROAD TURN RIGHT EAGLE AVE TURN RIGHT KINGFISHER TURN LEFT N2 TURN RIGHT R102 A EMPANGENI, MTUNZINI, GINGINDLOVU, MANDENI TO MANDENI TO STANGER TAXI RANK AND RETURN ON THE SAME ROUTE.			
12.19	2100DX2100M110140238 - MKUZE TO VRYHEID FROM MKUZE TAXI RANK, TURN LEFT KLEBE ROAD, TURN EAGLE AVE, TURN RIGHT N2, TURN LEFT R69, TURN LEFT R66,TURN RIGHT TO TAXI RANK AND RETURN ON THE SAME ROUTE.			
12.20	2100DX2206YH10129557 - MKUZE TO MANGQUNGUBEZANA			
	FROM MKUZE TAXI RANK TO MANGQUNGUBEZANA TURN LEFT KLEBE ROAD EAGLE AVE TURN LEFT TO KINGFISHER ROAD TURN LEFT TO P/8 TURN LEFT TO D 1887 PICK AND DROP AND RETURN TO THE SAME ROUTE.			
12.21	2100DX5100KC10140231 - MKUZE TO THABAZIMBI FROM MKUZE TAXI RANK TAXI RANK, TURN LEFT KLEBE ROAD, TURN RIGHT EAGLE AVE, TURN RIGHT KINGFISHER, TURN RIGHT N2. JOIN N17 TURN RIGHT BETHAL R545 TURN LEFT N4 TURN RIGHT N1 TURN LEFT N4 TURNRIGHT R511 TURN R510 TURN RIGHT ELAND STREET, TURN LEFT TO VANDEEJJL, TURN RIGHT TO THABAZIMBI TAXI RANK AND RETURN ON THE SAME ROUTE FROM MKUZE TAXI TO PRETORIA TAXI RANK, TURN LEFT KLEBE ROAD, TURN RIGHT EAGLE AVE, TURN RIGHT KINGFISHER, TURN RIGHT N2 JOIN N17 R545, TURN LEFT N4 JOIN M2 TURN RIGHT VENDEN STREET, TURN RIGHT TURN RIGHT IN PRETORIA TAXI RANK AND RETURN ON THE SAME ROUTE.			
12.22	2100DX61009S10129556 - MKUZE TO NDONSA FROM MKUZE TAXI RANK TO NDONSA TURN LEFT TO KLEBE ROAD TURN RIGHT TO EAGLE AVE TURN RIGHT TO KINGFISHER ROAD TURN RIGHT TO N2 TURN RIGHT TO P522 TURN RIGHT TO P449 PICK AND DROP AND RETURN TO THE SAE ROUTE.			
12.23	2100DX61009S10140245 - MKUZE RURAL TO KLERKSDORP FROM APPRPOVED TAXI RANK IN MKUZE, TURN LEFT KLEBE ROAD, TURN RIGHT EAGLE ROAD, TO RIGHT TO KINGFISHER, TURN RIGHT N2, STRAIGHT TO PONGOLO, PIET-RETIEF, ERMELO TURN RIGHT TO R23, TURN LEFT TO R21, TURN RIGHT TO R11, TURN LEFT TO MURRAY STREET, R29 TO BETHAL, TURN LEFT TO R29, TRIOCHARD, KINROSE ALENDRA TURN LEFT TO R50, TURN RIGHT TO N17, TURN LEFT TO N3, TURN LEFT TO N12, TURN LEFT TO ANDERSON.			
12.24	2100DX7100MF10129538 - MKUZE TO NONGOMA FROM MKUZE TAXI RANK TO NONGOMA TURN LEFT TO KLEBE ROAD TURN RIGHT TO EAGLE AVE TURN RIGHT TO KINGFISHER ROAD CROSS N2 R618 TURN RIGHT TO R66 TO NONGOMA PICK AND DROP AND RETURN TO THE SAME ROUTE.			
12.25	2100DX7100MF10140247 - MKUZE RURAL TO WELKOM FROM APPROVED TAXI RANK IN MKUZE TO WELKOM, TURN LEFT KLEBE ROAD, TURN EAGLE ROAD, TURN RIGHT TO R11, TURN LEFT TO MURRAY STREET R29, BETHAL TRICHARD KINROSS, ALENDRA, DEVON, SPRING N17 TURN LEFT TO N3, TURN LEFT TO N12 CARLTONVILLE, POTCHEFSTROOM TO WELKOM RANK AND RETURN.			
12.26	22077Z1205GJ10054689 - MKHUZE TO CARLTONVILLE			
	FROM MKUZE TURN LEFT KELBE ROAD TURN RIGHT EAGLE ROAD TO RIGHT TO KINGFISH ROADTURN RIGHT N2 STRAIGHT TO PONGOLA, PIET RETIEF ERMELO, TURN RIGHT EAGLE ROAD TO RIGHT TO KINGFISHER TURN RIGHT TO R23 TURN LEFT TO R21.			
12.27	22077Z1205GJ10054691 - MKUZE TO JOHANNESBURG			
	FROM APPROVED TAXI RANK IN MKUZE TURN LEFT KLEBE ROAD TURN RIGHT EAGLE ROAD TURN RIGHT TO KINGFISHER TURN TO N2 STRAIGHT TO PONGOLA, PIET RETIEF, EMELO TURN RIGHT R23 TURN LEFT R21 TURN RIGHT R11 TURN LEFT MURRAY STREET R29 TO BETHAL, TURN LEFT R29 TURN RIGHT R51 PAUL KRUGER HOOFWEG TURN, LEFT TO BENONI R29 TURN LEFT TO VOORTREKKER STRAIGHT TO BENONI TAXI RANK TURN, TO PIANTATION STREET M2, TURN LEFT TO RISSIK TURN RIGHT DIVILLERS TO PARK CITY IN JOHANNESBURG OR TURN LEFT JEOXLOVO, TURN LEFT TO WOLMARNE AND TURN LEFT HARRISION TO DEVILLERS TO PARK CITY IN JOHANNESBURG AND RETURN.			
12.28	22077Z22077Z0050620 - MKUZE TO MSELENI FROM MKUZE TAXI RANK TO MSELENI MKUZE P2-8 TURN RIGHT P236,TURN RIGHT P444 TO MSELENI D 1885 AND RETURN BACK PICK AND DROP ON THE SAME ROUTES.			
12.29	22077Z22077Z00050622 - MKUZE TO KWAJOBE			
	FROM MKUZE TAXI RANK INTO P2-8 TURN RIGHT P236 TURN RIGHT P444 TURN RIGHT D820 TO KWAJOBE AND RETURN BACK AND DROP.			
12.30	22077Z22077Z00050646 - MKUZE TO GUNJINI			
	FROM MKUZE TAXI RANK TO GUJINI MKUZE P2-8 TURN RIGHT P236 TURN RIGHT A1138 GUJINI AND RETURN PICK AND DROP ON THE SAME ROUTES			
12.31	22077Z22077Z00050649 - MKUZE TO MHLEKAZI			
10.00	FROM MKUZE TAXI RANK TO MHLEKAZI MKUZE P-2-8 TURN LEFT D1887 TO MHLEKAZI AND RETURN BACK TO THE SAME ROUTES PICK AND DROP			
12.32	22077Z22077Z00050651 - MKUZE TO VELAKUKHANYA  FROM MKUZE TAXI RANK TO VELAKUKHANYA MKUZEN2 TURN LEFT D 464 TURN RIGHT P2-8 TURN LEFT A1160 TURN RIGHT A1153 TO			
12.33	VELUKUKHANYA AND RETURN PICK AND DROP ON THE SAME ROUTES.  22077Z22077Z00050652 - MKUZE TO TSHANENI			
	FROM MKUZE TAXI RANK TO TSHANENI P2-8 TURN LEFT A 1158 TSHANENI RETURN BACK PICK AND DROP ON THE SAME ROUTES.			
12.34	22077Z22077Z00050653 - MKUZE TO MAVELA FROM MKUZE TAXI RANK TO MAVELA STORE P2-8 TURN RIGHT P 236 TURN LEFT D1823 TO MAVEL AAND RETURN BACK PICK AND DROP ON THE SAME ROUTES.			
12.35	22077Z22077Z00050656 - MKUZE TO PONGOLA			
	FROM MKUZE TAXI RANK TO PONGOLA MKUZE N2 TO PONGOLA TOWN AND RETURN BACK PICK ON THE SAME ROUTES.			
12.36	22077Z22077Z00050658 - FROM MKUZE TAXI RANK TO KWASIKHEMELE MKUZE N2 TURN RIGHT P522 TURN RIGHT P449 LEFT D9 TURN D1834 AND GO			
	STRAIGHT TO KWASIKHEMELELE AND TURN PICK AND DROP TO MKUZE TAXI RANK SAME ROUTES.			



transport
Department:
Transport
Province of KwaZulu-Natal

GAZETTE LGKZNG07-2021-MAY

**REGION: ALL** 

12.37	22077Z22077Z00050662 - MKUZE TO EKUHLEHLENI
	FROM MKUZE TAXI RANK TO EKUHLEHLENI MKUZE N2 TURN RIGHT P522 BHAMBANANA TURN LEFT P443 TO D 1841 TURN LEFT TO D1911 EKUHLEHLENI CLINIC AND PICK AND DROP ON THE SAME ROUTES.
12.38	22077Z22077Z00050663 - MKUZE TO MANYISENI
	FROM MKUZE TO MANYISENI CLINIC MKUZE N2 TURN RIGHT BHAMBANANA TURN LEFT P443 TO D1841 TO MANYISENI CLINIC AND RETURN TO THE SAME ROUTES PICK AND DROP
12.39	22077Z22077Z00050666 - MKUZE TO NDUMO
	FROM MKUZE TAXI RANK TO NDUMO TOWN MKUZE N2 RIGHT P522 BHAMBANANA TURN RIGHT P443 TURN LRFT P435 TO NDUMO AND RETURN BACK TO THE SAME ROUTES PICK AND DROP.
12.40	22077Z22077Z00050667 - MKUZE TO HLUHLUWE
	FROM MKUZE TAXI RANK TO HLUHLUWE MKUZE N2 TURN LEFT TO HLUHLUWE AND RETURN PICK AND DROP TO MKUZE TAXI RANK AND SAME ROUTES.
12.41	22077Z22077Z00050668 - MKUZE TO MTUBATUBA FROM MKUZE TAXI RANK TO MTUBATUBA MKUZE TAXI RANK EAGLE TO N2 TURN R102 TO MTUBATUBA AND RETURN PICK AND DROP TO MKUZE TAXI RANK AND SAME ROUTES.
12.42	22077Z22077Z00050669 - MKUZE TO EMPANGENI
	FROM MKUZE TAXI RANK TO EMPANGENI MKUZE TAXI RANK EAGLE TO N2 R34 EMPANGENI STATION AND EMPANGENI TO NKWALINI P393 RETURN PICK AND DROP TO MKUZE TAXI RANK AND SAME ROUTES.
12.43	22077Z22077Z00050670 - MKUZE TO KWANGWANASE
	FROM MKUZE TAXI RANK TO KWANGWANASE, MKUZE N2 TURN RIGHT P522 BHAMBANANA TURN RIGHT TO KWANGWANASE AND RETURN BACK PICK AND DROP ON THE ROUTES.
12.44	22077Z22077Z00050671 - MKUZE TO JOZINI
	FROM MKUZE TAXI RANK TO JOZINI MKUZE P2-8 TURN RIGHT P236 TURN LEFT P449 TURN LEFT P522 TO JOZINI TOWN RETURN BACK PICK AND DROP ON THE SAME ROUTES.
12.45	22077Z22079O00050664 - MKUZE TO INGWAVUMA
	FROM MKUZE TAXI RANK TO INGWAVUMA MKUZE N2 TURN RIGHT P522 BHAMANANA TURN LEFT P443 TO INGWAVUMA AND RETURN BACK PICK AND DROP ON THE SAME ROUTES .MKUZE TO INGWAVUMA MKUZE N2 RIGHT P5232 TURN LEFT D850 P443 TO INGWAVUMA AND RETURN PICK AND DROP ON THE SAME ROUTES.
12.46	22077Z22079O00050665 - MKUZE TO INGWAVUMA
	FROM MKUZE TAXI RANK TO INGWAVUMA MKUZE N2 TURN RIGHT P522 TURN LEFT D 850 TURN LEFT D1837 TO INGWAVUMA AND RETURN PICK AND DROP ON THE SAME ROUTES.
12.47	KZPRERC2762240 - JOZINI TO MBAZWANA
	FROM JOZINI TAXI RANK TO MBAZWANA TURN RIGHT INTO P444, TURN RIGHT INTO P444 TO MBAZWANA AND RETURN, PICK AND DROP USING THE SAME ROUTE.
12.48	KZPRERC2762289 - JOZINI TO MSELENI
	FROM JOZINI TAXI RANK TO MSELENI TURN RIGHT INTO P444 TO MSELENI D1885 PICK AND DROP AND RETURN, PICK AND DROP USING THE SAME ROUTE.
12.49	KZPRERC2762338 - JOZINI TO KWAJOBE
	FROM JOZINI TAXI RANK TO KWAJOBE TURN RIGHT INTO P444 TURN RIGHT INTO D820 TO KWAJOBE PICK AND DROP AND RETURN BACK AND DROP OFF USING THE SAME ROUTE.
12.50	KZPRERC2762387 - JOZINI TO GUJINI
	FROM JOZINI TAXI RANK TO GUJINI TURN RIGHT INTO A1138 GUJINI PICK AND DROP AND RETURN USING THE SAME ROUTE.
12.51	KZPRERC2762436 - JOZINI TO MHLEKAZI
	FROM JOZINI TAXI RANK TO MHLEKAZI MKUZE P-2-8 TURN LEFT INTO D1887 TO MHLEKAZI AND RETURN ON THE SAME ROUTE PICK AND DROP.
12.52	KZPRERC2762485 - JOZINI TO VELAKUKHANYA FROM JOZINI TAXI RANK TO VELAKUKHANYA MKUZE N2 TURN LEFT INTO D464 TURN LEFT INTO D464 TURN RIGHT INTO P2-8 TURN LEFT INTO A1160
10.50	TURN RIGHT INTO A1153 TO VELAKUKHANYA AND RETURN PICK AND DROP ON THE SAME ROUTE.
12.53	KZPRERC2762534 - JOZINI TO TSHANENI FROM JOZINI TAXI RANK TO TSHANENI P2-8 TURN RIGHT INTO P236 TURN LEFT INTO D1823 TO MAVELA PICK AND DROP AND RETURN USING THE
10.54	SAME ROUTE.
12.54	KZPRERC2762583 - JOZINI TO MAVELA FROM JOZINI TAXI RANK TO MAVELA STORE P2-8 TURN RIGHT INTO P236 TURN LEFT INTO K1823 TO MAVELA PICK AND DROP AND RETURN PICK AND
12.55	DROP ON THE SAME ROUTE.  KZPRERC2762632 - JOZINI TO PONGOLA
	FROM JOZINI TAXI RANK TO PONGOLA TURN LEFT FROM TAXI RANK STRAIGHT AND TURN RIGHT INTO N2 TO PONGOLA TOWN PICK AND DROP AND RETURN USING THE SAME ROUTE.
12.56	KZPRERC2762681 - JOZINI TO KWASIKHEMELELE
	FROM JOZINI TAXI RANK TO KWASIKHEMELELE JOZINI N2 TURN RIGHT P522 TURN RIGHT INTO P449 LEFT D9 TURN D1834 AND GO STRAIGHT TO KWASIKHEMELELE PICK AND DROP AND RETURN USING THE SAME ROUTE.



GAZETTE LGKZNG07-2021-MAY REGION: ALL

CLINIO PICK AND DROP AND RETURN USING THE SAME ROUTE.  12.89 KZPREGOZEZETS - JOZINI TO MANYISEN LEVEN SET SAME ROUTE.  12.89 KZPREGOZEZETS - JOZINI TO MANYISEN LEVEN REGISTRATE SAME ROUTE.  12.89 KZPREGOZEZES - JOZINI TO INGWAVUMA PICK AND ROPE AND REPOR AND RETURN USING THE SAME ROUTE.  12.89 KZPREGOZEZES - JOZINI TO INGWAVUMA JOZINI NE TURN RIGHT INTO PS22 BHAMBANANA TURN LEFT INTO P443 TO INGWAVUMA PICK AND DROP AND RETURN USING THE SAME ROUTE.  JOZINI TO INGWAVUMA (ALTERNATIVE)  FROM JOZINI TAXI RANK TURN RIGHT INTO P522 TURN RIGHT INTO P522 TURN LEFT INTO D850 TURN LEFT INTO D1837 TO INGWAVUMA PICK AND DROP AND RETURN USING THE SAME ROUTE.  12.60 KZPREGOZEZEST - JOZINI TO NOUNO  FROM JOZINI TAXI RANK TURN RIGHT INTO P522 BHAMBANANA TURN RIGHT INTO P443 TURN LEFT INTO D437 TO INGWAVUMA PICK AND RETURN WITH PASSENGES ON THE SAME ROUTE.  12.61 KZPREGOZEZEST - JOZINI TO NOUNO  FROM JOZINI TAXI RANK TURN RIGHT INTO P528 BHAMBANANA TURN RIGHT INTO P445 TURN LEFT INTO D435 UP TO NDUMO PICK AND DROP AND RETURN WITH PASSENGES ON THE SAME ROUTE.  12.62 KZPREGOZEZEST - JOZINI TO HOUND FROM THE SAME ROUTE.  12.63 KZPREGOZEZEST - JOZINI TO HUHLUWE  FROM JOZINI TAXI RANK TURN LIGHT WITH JOZINI ROAD AND ON N2 TURN LEFT STRAIGHT TO HLUHLUWE TAXI RANK AND RETURN WITH PASSENGERS USING THE SAME ROUTE.  12.64 KZPREGOZEZESST - JOZINI TO INTO MITHATURA TURN RIGHT INTO N2 TURN LEFT INTO RIG TO TURN AND RETURN WITH PASSENGERS USING THE SAME ROUTE.  12.65 KZPREGOZEZESST - JOZINI TO INTO MITHATURA TURN RIGHT INTO N2 TURN LEFT INTO RIGHT TO THUR AND AND RETURN WITH PASSENGERS USING THE SAME ROUTE.  12.66 KZPREGOZEZESST - JOZINI TO INTO MITHATURA TURN RIGHT INTO N2 STRAIGHT PASS HLUHLUWE. MITHATURA TRANGHT THEN TURN RIGHT INTO PASSENGERS USING THE SAME ROUTE.  12.66 KZPREGOZEZESST - JOZINI TO INFORMATION TO TAKE LEFT INTO N2 STRAIGHT PASS PLUBLUWE. MITHATURA THANK AND RETURN WITH PASSENGERS USING THE SAME ROUTE.  12.67 KZPREGOZEZESST - JOZINI TO INFORMATION TO TAKE LEFT INTO N2 STRAIGHT PASS PONGOLA STRAIGHT THEN THIS PIGS SEMELO JON	12.57	KZPRERC2762730 - JOZINI TO EKUHLEHLENI
PEOM. ACTION TAX IDAMS TO MANYSEN CLIND. ACTION IN TURN RIGHT AT BHANGANANA TURN LEFT INTO P44S TO D1841 TO MANYSEN CLINIC PIO.  AND DIOTO AND RETURN WISIND THE SAME ROUTE.  PEOM. ACTION TAX IDAMS TO INCOMPANIAN.  FROM JOINT TAX IDAMS TO INCOMPANIAN.  AND RETURN USIND THE SAME ROUTE.  JOZINI TO INCOMPANIAN ACTION THE SAME ROUTE.  PROM. ACTION TAX IDAMS THE INCOMPANIAN.  ACTION THE SAME ROUTE.  PROM. ACTION TAX IDAMS THE INCOMPANIAN.  PROM. ACTION TO INCOMPANIAN.  PROM. ACTION TO INCOMPANIAN.  PROM. ACTION TO INCOMPANIAN.  RETURN USIND THE SAME ROUTE.  PROM. ACTION THE S		FROM JOZINI TAXI RANK TO EKUHLEHLENI JOZINI N2 TURN RIGHT P522 BHAMBANANA TURN LEFT P443 TO D1841 TURN LEFT TO D1911 EKUHLEHLENI CLINIC PICK AND DROP AND RETURN USING THE SAME ROUTE.
AND DRICK AND RETURN USING THE SAME ROUTE.  12.50 KEPPERGERGESS - JOSEN TO KINGWAYUMA JOZIN N2 TURN RIGHT INTO P922 BHAMBANANA TURN LEFT INTO P445 TO INGWAYUMA PICK AND DROP AND RETURN USING THE SAME ROUTE.  12.61 FROM JOZINI TAXI RANK TURN RIGHT INTO P922 TURN RIGHT INTO P922 TURN LEFT INTO D850 TURN LEFT INTO D857 TO INGWAYUMA PICK AND DROP AND RETURN USING THE SAME ROUTE.  12.62 REPRESENTED AND WAS THE SAME ROUTE.  12.63 REPRESENTED AND WAS THE SAME ROUTE.  12.64 REPRESENTED AND WAS THE SAME ROUTE.  12.65 REPRESENTED AND WAS THE SAME ROUTE.  12.66 REPRESENTED AND WAS THE SAME ROUTE.  12.67 REPRESENTED AND WAS THE SAME ROUTE.  12.68 REPRESENTED AND WAS THE SAME ROUTE.  12.69 REPRESENTED AND WAS THE SAME ROUTE.  12.60 REPRESENTED AND WAS THE SAME ROUTE.  12.61 REPRESENTED AND WAS THE SAME ROUTE.  12.62 REPRESENTED AND WAS THE SAME ROUTE.  12.63 REPRESENTED AND WAS THE SAME ROUTE.  12.64 REPRESENTED AND WAS THE SAME ROUTE.  12.65 REPRESENTED AND WAS THE SAME ROUTE.  12.66 REPRESENTED AND WAS THE SAME ROUTE.  12.67 REPRESENTED AND WAS THE SAME ROUTE.  12.68 REPRESENTED AND WAS THE SAME ROUTE.  12.69 REPRESENTED AND WAS THE SAME ROUTE.  12.60 REPRESENTED AND WAS THE SAME ROUTE.  12.61 REPRESENTED AND WAS THE SAME ROUTE.  12.62 REPRESENTED AND WAS THE SAME ROUTE.  12.63 REPRESENTED AND WAS THE SAME ROUTE.  12.64 REPRESENTED AND WAS THE SAME ROUTE.  12.65 REPRESENTED AND WAS THE SAME ROUTE.  12.66 REPRESENTED AND WAS THE SAM	12.58	KZPRERC2762779 - JOZINI TO MANYISENI
FOOL JOZINI TAX PANK TO INGWAYUMA JOZINI NZ TURN RIGHT INTO PS22 BHAMBANANA TURN LEFT INTO P443 TO INGWAYUMA PICK AND DROP AND RETURN USING THE SAME ROUTE.  FROM JOZINI TAXI RANK TURN RIGHT INTO PS22 TURN RIGHT INTO P522 TURN LEFT INTO D850 TURN LEFT TO D850 TURN LEFT INTO D850 TURN LEFT INTO D850 TURN LEFT TO WARD TO D850 TURN LEFT TO WARD TURN LEFT TO WARD		FROM JOZINI TAXI RANK TO MANYISENI CLINIC JOZINI N2 TURN RIGHT AT BHAMBANANA TURN LEFT INTO P443 TO D1841 TO MANYISENI CLINIC PICK AND DROP AND RETURN USING THE SAME ROUTE.
AND RETURN USING THE SAME ROUTE  JOZINI TO INGWAVUMA LATERNATIVE INTO PS22 TURN RIGHT INTO PS22 TURN LEFT INTO D850 TURN LEFT INTO D1837 TO INGWAVUMA PICK AND  PROPA JOZINI TAXI RANK TURN RIGHT INTO PS22 TURN RIGHT INTO PS22 TURN LEFT INTO D850 TURN LEFT INTO D1837 TO INGWAVUMA PICK AND  PROM JOZINI TAXI RANK TURN RIGHT INTO PS22 BHAMBANIANA TURN RIGHT INTO P443 TURN LEFT INTO P435 UP TO NDUMO PICK AND DROP AND  RETURN WITH PASSENCERS ON THE SAME ROUTE.  12.61  12.67	12.59	KZPRERC2762828 - JOZINI TO INGWAVUMA
FOOL 9.2781 TAY RANK TURN RIGHT INTO PSS2 TURN RIGHT INTO PSS2 TURN LEFT INTO DISSO TURN LEFT INTO DISSY TO INGWAYUMA PICK AND DROP AND PERUN WISHON THE SAME ROUTE.  12.60 KZPRERCZ762877 - JOZNI TO NOUMO PICK AND DROP AND RETURN WITH PASSENGERS ON THE SAME ROUTE.  12.61 KZPRERCZ762877 - JOZNI TO NUMBER RIGHT INTO PSS2 BHAMBANANA TURN RIGHT INTO P443 TURN LEFT INTO P435 UP TO NOUMO PICK AND DROP AND RETURN WITH PASSENGERS ON THE SAME ROUTE.  12.62 KZPRERCZ762867 - JOZNI TO HUDELUWE FROM JOZNI TAY RANK TURN LEFT STRAIGHT WITH JOZNI ROAD AND ON N2 TURN LEFT INTO RIGHT TO HUDHLUWE TAXI RANK AND RETURN WITH PASSENGERS USING THE SAME ROUTE.  12.62 KZPRERCZ762867 - JOZNI TO MTUBATUBA FROM JOZNI TO MTUBATUBA TAXI RANK USING EAGLE TURN LEFT ON N2 TURN LEFT INTO RIGHT TO MUBATUBA AND RETURN WITH PASSENGER USING THE SAME ROUTE.  12.63 KZPRERCZ76367 - JOZNI TO EMPANCEN FROM JOZNI TAY HARK TURN LEFT INTO DROZ TURN LEFT INTO N2 STRAIGHT PASS INJURILUWE, MTUBATUBA STRAIGHT THEN TURN RIGHT INTO PASS STRAIGHT AND TURN LEFT INTO MAN ROAD THEN TURN RIGHT INTO TANNER ROAD UP TO B FRANK TAXI RANK AND RETURN WITH PASSENGERS USING THE SAME ROUTE.  12.64 KZPRERCZ76312 - JOZNI TO MHAUZE FROM JOZNI TAXI RANK LEFT INTO M2 TAKE LEFT INTO NE STRAIGHT THOS LEFT AND THEN LEFT INTO MAN ROAD THEN TURN RIGHT INTO TANNER ROAD UP TO B FRANK TAXI RANK AND RETURN WITH PASSENGERS USING THE SAME ROUTE.  12.65 KZPRERCZ76312 - JOZNI TO KWANGWANASE FROM JOZNI TAXI RANK TURN LEFT INTO PS2 TAY LUCTION TURN RIGHT INTO NEEDE UP TO MIGHUZE TAXI RANK AND RETURN WITH PASSENGERS USING THE SAME ROUTE.  12.66 KZPRERCZ76312 - JOZNI TO CKWANGWANASE FROM JOZNI TAXI RANK TURN LEFT INTO PS2 TURN LIGHT INTO NE STRAIGHT PASS PONGOLA STRAIGHT PASS PIET RITGE PASS EMBELD JON NEY TURN RIGHT TO TO STRAIGHT PASS PIET RITGE PASS EMBELD JON NEY TURN RIGHT TO TO ADMINISTED TO CALL TOWN LIE TO THE TO THE TO THE TOT DE STRAIGHT PASS PIET RITGE PASS PIET RITGE PASS EMBELD JON NEY TURN RIGHT TO THE ADMINISTED TO BE SAME ROUTE.  12.66 KZPRERCZ763147 - JOZNI TO ADMINISTED THE TOT TO		
DROP AND RETURN USING THE SAME ROUTE.  12.60 KZPPERGZERS77 - JOZINI TO NOUMO  FROM JOZINI TAXI RANK TURN RIGHT INTO BS22 BHAMBANANA TURN RIGHT INTO P443 TURN LEFT INTO P455 UP TO NDUMO PICK AND DROP AND RETURN WITH PASSENGERS ON THE SAME ROUTE.  12.61 KZPPERGZZES262 - JOZINI TO HULH-LUWE  FROM JOZINI TAXI RANK TURN LEFT SAME ROUTE.  12.62 KZPRERGZZES263 - JOZINI TO HULH-LUWE  FROM JOZINI TAXI RANK TURN LEFT SAME ROUTE.  12.63 KZPRERGZZES263 - JOZINI TO MUDATUBA  FROM JOZINI TAXI RANK TURN LEFT SAME ROUTE.  12.64 KZPRERGZZES263 - JOZINI TO MUDATUBA  FROM JOZINI TAXI RANK TURN LEFT INTO PS22 TURN LEFT INTO RO STRAIGHT PASS HULHLUWE, MTUBATUBA AND RETURN WITH PASSENGER  12.65 KZPRERGZZES263 - JOZINI TO EMPANGEN  FROM JOZINI TAXI RANK TURN LEFT INTO PS22 TURN LEFT INTO RO STRAIGHT PASS HULHLUWE, MTUBATUBA STRAIGHT THEN TURN RIGHT INTO PASSENGERS OBIONI THE SAME ROUTE.  12.64 KZPRERGZZES367 - JOZINI TO MIGHUZE  FROM JOZINI TAXI RANK TURN LEFT INTO DS2 TURN LEFT INTO RO STRAIGHT PASS HULHLUWE, MTUBATUBA STRAIGHT THEN TURN RIGHT INTO PASSENGERS OBIONI THE SAME ROUTE.  12.65 KZPRERGZZES367 - JOZINI TO MIGHUZE  FROM JOZINI TAXI RANK LEFT INTO DS TAKE LEFT INTO KINGFISH LEFT INTO KLEBE UP TO MKHUZE TAXI RANK AND RETURN WITH PASSENGERS USING THE SAME ROUTE.  12.66 KZPRERGZZES367 - JOZINI TO KWANGWANASE  FROM JOZINI TAXI RANK TURN RIGHT TINTO PS22 IN T-JUCTION TURN RIGHT INTO P433 STRAIGHT TO KWANGWANASE TAXI RANK AND RETURN WITH PASSENGERS USING THE SAME ROUTE.  12.67 KZPRERGZZES317 - JOZINI TO CALTONYULE  FROM JOZINI TAXI RANK TURN RIGHT TINTO PS22 IN T-JUCTION TURN RIGHT INTO PS35 PNOOLA STRAIGHT PASS PIET RITTEE PASS ERMELO, JOIN NIT TURN RIGHT INTO RAS STRAIGHT TO KARDING TO RESULT TO CARTONYULE AND INTO TURN RIGHT TINTO RESULT TO CARTONYULE AND INTO TURN RIGHT TO RAS ORDINARY TO RESULT TO CARTONYULE AND INTO TURN RIGHT TO RAS ORDINA		JOZINI TO INGWAVUMA (ALTERNATIVE)
FROM JOZINI TAXI BANK TURN RIGHT INTO PS22 BHAMBANANA TURN RIGHT INTO P443 TURN LEFT INTO P45S UP TO NDUMO PICK AND DROP AND RETURN WITH PASSENGERS ON THE SAME ROUTE.  FROM JOZINI TAXI BANK TURN LEFT SRAIGHT WITH JOZINI ROAD AND ON N2 TURN LEFT STRAIGHT TO HLUHLUWE TAXI RANK AND RETURN WITH PASSENGERS USING THE SAME ROUTE.  12.62 KZPRERCZ78295 - JOZINI TO MUBATUBA THE SAME ROUTE.  12.63 ZYPERCZ78295 - JOZINI TO MUBATUBA THE SAME ROUTE.  12.64 KZPRERCZ78295 - JOZINI TO MUBATUBA THE SAME ROUTE.  12.65 ZYPERCZ782924 - JOZINI TO EMPANGENI FROM JOZINI TAXI RANK TURN LEFT INTO PS22 TURN LEFT INTO N2 STRAIGHT PASS HLUHLUWE, MTUBATUBA AND RETURN WITH PASSENGER USING THE SAME ROUTE.  12.64 KZPRERCZ780274 - JOZINI TO MKHUZE FROM JOZINI TAXI RANK LURN LEFT INTO PS22 TURN LEFT INTO N2 STRAIGHT PASS HLUHLUWE, MTUBATUBA STRAIGHT THEN TURN RIGHT INTO PASSENGERS USING THE SAME ROUTE.  12.65 KZPRERCZ780073 - JOZINI TO MKHUZE FROM JOZINI TAXI RANK LURN RIGHT INTO TAXE LEFT INTO KINGFISH LEFT INTO KLEBE UP TO MKHUZE TAXI RANK AND RETURN WITH PASSENGERS USING THE SAME ROUTE.  12.66 KZPPERCZ780173 - JOZINI TO KWANGWANASE FROM JOZINI TAXI RANK TURN RIGHT INTO PS22 INTO RIGHT INTO N2 STRAIGHT TO KWANGWANASE TAXI RANK AND RETURN WITH PASSENGERS USING THE SAME ROUTE.  12.67 KZPERCZ780173 - JOZINI TO KWANGWANASE FROM JOZINI TAXI RANK TURN RIGHT INTO PS22 IN T-JUCTION TURN RIGHT INTO N2 STRAIGHT TO KWANGWANASE TAXI RANK AND RETURN WITH PASSENGERS USING THE SAME ROUTE.  12.67 KZPERCZ780173 - JOZINI TO KWANGWANASE FROM JOZINI TAXI RANK TURN RIGHT INTO PS22 INTO RIGHT INTO N2 STRAIGHT PASS PONGOLA STRAIGHT FASS PIET RITLEF PASS ERMELO JOIN N7 TURN RIGHT INTO N2 STRAIGHT PASS PONGOLA STRAIGHT FOR SPET RITLEF PASS ERMELO JOIN N7 TURN RIGHT INTO N2 STRAIGHT INTO N2 STRAIGHT THEN RIGHT TO RE3 UP TO CARLTONVILLE AND RETURN WITH PASSENGERS USING THE SAME ROUTE.  12.67 KZPERCZ78029 - JOZINI TO GENERAL TRICHARD KINGSE DEVON SPRINGS. TURN RIGHT INTO PONGOLA PIET RETERE TURN RIGHT TO RE3. TURN LEFT TO VOCOTTHERERS USING THE SAME ROUTE.  12.67 KZPERCZ		FROM JOZINI TAXI RANK TURN RIGHT INTO P522 TURN RIGHT INTO P522 TURN LEFT INTO D850 TURN LEFT INTO D1837 TO INGWAVUMA PICK AND DROP AND RETURN USING THE SAME ROUTE.
RETURN WITH PASSENGERS ON THE SAME ROUTE.  12.61 KZPERCZ782894 JOZINI TO HULHUWE  FROM JOZINI TAXI RANK TURN LEFT SRAIGHT WITH JOZINI ROAD AND ON N2 TURN LEFT STRAIGHT TO HULHUWE TAXI RANK AND RETURN WITH PASSENGERS UBING THE SAME ROUTE.  12.62 KZPERCZ78375 - JOZINI TO MTUBATUBA  FROM JOZINI TO MTUBATUBA TAXI RANK USING EAGLE TURN LEFT ON N2 TURN LEFT INTO RI02 TO MTUBATUBA AND RETURN WITH PASSENGER USING THE SAME ROUTE.  12.63 KZPERCZ78024 - JOZINI TO EMPANGENI  FROM JOZINI TOM TURN LEFT INTO RYSE TURN LEFT INTO N2 STRAIGHT PASS MULHUWE, MTUBATUBA STRAIGHT THEN TURN RIGHT INTO PASS STRAIGHT AND TURN LEFT INTO MAD THEN THEN THEN RIGHT INTO PASS STRAIGHT AND TURN LEFT INTO MAD THEN THEN RIGHT INTO TAXIS STRAIGHT AND TURN LEFT INTO MAD THEN THEN RIGHT INTO TAXIS STRAIGHT AND TURN LEFT INTO MAD THEN THEN RIGHT INTO TAXIS STRAIGHT AND TURN LIFT INTO MAD THEN THEN RIGHT INTO TAXIS STRAIGHT AND TURN LIFT INTO MAD THEN THEN RIGHT INTO TAXIS STRAIGHT AND TURN WITH PASSENGERS USING THE SAME ROUTE.  12.64 KZPERCZ780373 - JOZINI TO MINIMADA TAXIS LEFT INTO KINGPISH LEFT INTO KLEBE UP TO MICHUZE TAXI RANK AND RETURN WITH PASSENGERS USING THE SAME ROUTE.  12.65 KZPERCZ780373 - JOZINI TO KWANGWANASE  FROM JOZINI TAXI RANK TURN RIGHT INTO PS22 INTO RIGHT INTO NO THEN RIGHT INTO RASS STRAIGHT PASS STRAIGHT TO KWANGWANASE TAXI RANK AND RETURN WITH PASSENGERS USING THE SAME ROUTE.  12.66 KZPERCZ780374 - JOZINI TO CALTONVILLE  FROM JOZINI TAXI RANK TURN RIGHT INTO PS22 INTO RIGHT INTO NO STRAIGHT PASS PONGOLA STRAIGHT PASS PIET RITTEP PASS SEMELO. JOIN INTO TURN RIGHT INTO RIGHT INTO RESET RITTEP PASS SEMELO. JOIN INTO TURN RIGHT INTO RIGHT INTO RIGHT INTO RESET RITTEP PASS SEMELO. JOIN INTO TURN RIGHT INTO RIGHT INTO RIGHT INTO RESET RITTEP PASS SEMELO. JOIN INTO TURN RIGHT INTO A STRAIGHT PASS PONGOLA STRAIGHT PASS PIET RITTEP PASS SEMELO. JOIN INTO TURN RIGHT INTO RIGHT INTO RESET RATE OF THE RITTER PASS SEMELO. JOIN INTO TURN RIGHT INTO RIGHT INTO RESET RATE OF THE RITTER PASS SEMELO. JOIN INTO THE RITTER PASS SEMELO. JOIN IN	12.60	KZPRERC2762877 - JOZINI TO NDUMO
FROM JOZINI TAXI RANK TURN LEFT SRAIGHT WITH JOZINI ROAD AND ON N2 TURN LEFT STRAIGHT TO HLUHLUWE TAXI RANK AND RETURN WITH PASSENGERS USING THE SAME ROUTE.  ROAD JOZINI TO MTUBATUBA TAXI RANK USING EAGLE TURN LEFT ON N2 TURN LEFT INTO R102 TO MTUBATUBA AND RETURN WITH PASSENGER USING THE SAME ROUTE.  ROAD JOZINI TAXI RANK TURN LEFT INTO R952 TURN LEFT INTO N2 STRAIGHT PASS INLURLUWE. MTUBATUBA AND RETURN WITH PASSENGER USING THE SAME ROUTE.  ROAD JOZINI TAXI RANK TURN LEFT INTO MAIN ROAD THEN TURN RIGHT INTO TAXINER ROAD UP TO B-RANK TAXI RANK AND RETURN WITH PASSENGERS USING THE SAME ROUTE.  ROAD JOZINI TAXI RANK LEFT INTO N2 TAKE LEFT INTO KINGFISH LEFT INTO KLEBE UP TO MKHUZE TAXI RANK AND RETURN WITH PASSENGERS USING THE SAME ROUTE.  ROAD JOZINI TAXI RANK TURN LIGHT INTO PS22 TURN RIGHT INTO PASSENGERS USING THE SAME ROUTE.  ROAD JOZINI TAXI RANK TURN RIGHT INTO PS22 IN T-JUCTION TURN RIGHT INTO P44S STRAIGHT TO KWANGWANASE TAXI RANK AND RETURN WITH PASSENGERS USING THE SAME ROUTE.  ROAD JOZINI TAXI RANK TURN RIGHT INTO PS22 IN T-JUCTION TURN RIGHT INTO P44S STRAIGHT TO KWANGWANASE TAXI RANK AND RETURN WITH PASSENGERS USING THE SAME ROUTE.  ROAD JOZINI TAXI RANK TURN RIGHT INTO PS22 IN T-JUCTION TURN RIGHT INTO P44S STRAIGHT TO KWANGWANASE TAXI RANK AND RETURN WITH PASSENGERS USING THE SAME ROUTE.  ROAD JOZINI TAXI RANK TURN LEFT WITO PS22 TURN RIGHT INTO N2 STRAIGHT PASS PONDOLA STRAIGHT PASS PET RITLEF PASS REMELO JOIN N1 TITURN RIGHT TOR STRAIGHT PASS KLERSDORF THEN TURN RIGHT INTO R23 TUPN LEFT TO MININGS BETWEN WITH PASSENGERS USING THE SAME ROUTE.  ROAD JOZINI TAXI RANK TURN LEFT WITO PS22 TURN RIGHT INTO N2 STRAIGHT PASS PONDOLA STRAIGHT PASS PET RITLEF PASS REMELO JOIN N1 TAXI RANK TURN LEFT TO TO PS25 TURN RIGHT INTO N2 STRAIGHT PASS PONDOLA STRAIGHT PASS PET RITLEF TURN RIGHT TO PS25 TURN RIGHT INTO N2 STRAIGHT PASS PONDOLA STRAIGHT PASS PET RITLEF TOR PS25 TURN LEFT TO MININGS DEVON SORRINGS. TURN RIGHT INTO PONDOLA, PIET RETIEF TURN RIGHT TO PS25 TURN LEFT TO MININGS DEVON SORRINGS. TURN RIGHT		
PASSENGERS USING THE SAME ROUTE.  12.62 KZPPEGC728973 - JOZINI TO MUBATUBA FROM JOZINI TO MTUBATUBA TAXI RANK USING EAGLE TURN LEFT ON N2 TURN LEFT INTO R102 TO MTUBATUBA AND RETURN WITH PASSENGER USING THE SAME ROUTE.  FROM JOZINI TO MTUBATUBA TAXI RANK USING EAGLE TURN LEFT INTO N2 STRAIGHT PASS HUHLUWE, MTUBATUBA STRAIGHT THEN TURN RIGHT INTO PASSENGERS USING THE SAME ROUTE.  12.64 KZPPEGC728902 - JOZINI TO EMPANGEN FROM JOZINI TAXI RANK TURN LEFT INTO M2 TAKE LEFT INTO N2 STRAIGHT PASS HUHLUWE, MTUBATUBA STRAIGHT THEN TURN RIGHT INTO PASSENGERS USING THE SAME ROUTE.  12.64 KZPPEGC728973 - JOZINI TO MCHUZE FROM JOZINI TAXI RANK LURN RIGHT INTO PAS AKE LEFT INTO KINGFISH LEFT INTO KLEBE UP TO MKHUZE TAXI RANK AND RETURN WITH PASSENGERS SING THE SAME ROUTE.  12.65 KZPPERC2788122 - JOZINI TO KWANGWANASE FROM JOZINI TAXI RANK TURN RIGHT INTO PS22 IN TJUCTION TURN RIGHT INTO P443 STRAIGHT TO KWANGWANASE TAXI RANK AND RETURN WITH PASSENGERS USING THE SAME ROUTE.  12.66 KZPPERC2788171 - JOZINI TO CALTONYLLE FROM JOZINI TAXI RANK TURN LEFT INTO PS22 TURN RIGHT INTO N2 STRAIGHT PASS PONQULA STRAIGHT PASS PIET RITIEF PASS FRIELD JOIN N17 TURN RIGHT INTO D3 STRAIGHT PASS KLERSDORF THEN TURN RIGHT INTO R23 UP TO CARLTONYLLE AND RETURN WITH PASSENGERS USING THE SAME ROUTE.  12.67 KZPRERC2783123 - JOZINI TO JOHANNESBURG FROM JOZINI TAXI RANK TURN LEFT INTO PS22 TURN RIGHT INTO N2 STRAIGHT PASS PONQULA STRAIGHT PASS PIET RITIEF PASS FRIELD JOIN N17 TURN RIGHT BY D43 STRAIGHT PASS KLERSDORF THEN TURN RIGHT INTO R23 UP TO CARLTONYLLE AND N17 TURN RIGHT BY D43 STRAIGHT BY D45 STRAIGHT PASS KLERSDORF THEN TURN RIGHT INTO R23 UP TO CARLTONYLLE AND N17 TURN RIGHT BY D45 STRAIGHT BY D	12.61	KZPRERC2762926 - JOZINI TO HLUHLUWE
FROM JOZINI TO MTUBATUBA TAXI RANK USING EAGLE TURN LEFT ON N2 TURN LEFT INTO R102 TO MTUBATUBA AND RETURN WITH PASSENGER USING THE SAME ROUTE.  12.63 KZPREGZ785024 - JOZINI TO EMPANGENI FROM JOZINI TAXI RANK TURN LEFT INTO P22 TURN LEFT INTO N2 STRAIGHT PASS HLUHLUWE, MTUBATUBA STRAIGHT THEN TURN RIGHT INTO P45 STRAIGHT AND TURN LEFT INTO MAIN ROAD THEN TURN RIGHT INTO TANNER ROAD UP TO B-RANK TAXI RANK AND RETURN WITH PASSENGERS USING THE SAME ROUTE.  12.64 KZPREGZ7850372 - JOZINI TO MKHUZE FROM JOZINI TAXI RANK LEFT INTO N2 TAKE LEFT INTO KINGFISH LEFT INTO KLEBE UP TO MKHUZE TAXI RANK AND RETURN WITH PASSENGERS USING THE SAME ROUTE.  12.65 KZPREGZ785132 - JOZINI TO KWANGWANASE FROM JOZINI TAXI RANK TURN RIGHT INTO P522 IN T-JUCTION TURN RIGHT INTO P443 STRAIGHT TO KWANGWANASE TAXI RANK AND RETURN WITH PASSENGERS USING THE SAME ROUTE.  12.66 KZPRERCZ7863121 - JOZINI TO CALTONVILLE FROM JOZINI TAXI RANK TURN LEFT INTO P522 IN T-JUCTION TURN RIGHT INTO P443 STRAIGHT TO KWANGWANASE TAXI RANK AND RETURN WITP PASSENGERS USING THE SAME ROUTE.  12.67 KZPRERCZ783171 - JOZINI TO CALTONVILLE FROM JOZINI TAXI RANK TURN LEFT INTO P522 TURN RIGHT INTO N2 STRAIGHT PASS PONGOLA STRAIGHT PASS PIET RITIEF PASS FRIME.O JOIN RETURN WITH PASSENGERS USING THE SAME ROUTE.  12.67 KZPRERCZ783220 - JOZINI TO JOHANNESBURG FROM JOZINI TAXI RANK TURN LEFT INTO P522 TURN RIGHT INTO N2 STRAIGHT INTO PONGOLA, PIET RETIEF TURN RIGHT THO P32 UP TO CARLTONVILLE AND WORTHCKNERY STREET REF TO BETHAL. TICHCHARD, KINROSE DEVON SPRINGS, TURN RIGHT TO P30 OF RIMELO JOIN NIT STRAIGHT THEN TURN RIGHT TO NUTH LEFT TO WORTHCKNERY TO BELOWIN THE SAME ROUTE.  12.67 KZPRERCZ783220 - JOZINI TO JOHANNESBURG WAS THE PASSENGERS STRAIGHT THEN TURN LEFT TO NOT WORTHCKNERY TO BETHAL. TRICHARD, KINROSE DEVON SPRINGS, TURN RIGHT TO P30. OF RIMELO JOIN NIT STRAIGHT THEN TURN RIGHT TO NOT SURN RIGHT TO P30. OF RIMELO JOIN NIT STRAIGHT THEN TURN RIGHT TO NOT SURN RIGHT TO P30. OF RIMELO JOIN NIT STRAIGHT THEN TURN RIGHT TO NOT SURN RIGHT THEN TURN RIGHT TO P31. TURN		
USING THE SAME ROUTE.  12.63 (XPRERCZ763024 - JOZINI TO EMPANGENI)  FROM JOZINI TAXI RANK TURN LEFT INTO P522 TURN LEFT INTO N2 STRAIGHT PASS HLUHLUWE, MTUBATUBA STRAIGHT THEN TURN RIGHT INTO P47S STRAIGHT AND TURN LEFT INTO MAIN ROAD THEN TURN RIGHT INTO TANNER ROAD UP TO B-RANK TAXI RANK AND RETURN WITH PASSENGERS USING THE SAME ROUTE.  12.64 (XPRERCZ763073 - JOZINI TO MKHUZE FROM JOZINI TO MKHUZE FROM JOZINI TAXI RANK AND RETURN WITH PASSENGERS USING THE SAME ROUTE.  12.65 (XPRERCZ763122 - JOZINI TO KWANGWANASE FROM JOZINI TAXI RANK TURN RIGHT INTO P522 IN T-JUCTION TURN RIGHT INTO P443 STRAIGHT TO KWANGWANASE TAXI RANK AND RETURN WITH PASSENGERS USING THE SAME ROUTE.  12.66 (XPRERCZ7631122 - JOZINI TO KWANGWANASE FROM JOZINI TAXI RANK TURN RIGHT INTO P522 IN T-JUCTION TURN RIGHT INTO P443 STRAIGHT TO KWANGWANASE TAXI RANK AND RETURN WITH PASSENGERS USING THE SAME ROUTE.  12.67 (XPRERCZ763112 - JOZINI TO CALTONVILLE FROM JOZINI TAXI RANK TURN LIEFT INTO P522 IN T-JUCTION TURN RIGHT INTO P443 STRAIGHT TO KWANGWANASE TAXI RANK AND RETURN WITH PASSENGERS USING THE SAME ROUTE.  12.67 (XPRERCZ763171 - JOZINI TO CALTONVILLE FIT TO P522 INTO RESTRAIGHT PASS PONGOLA STRAIGHT PASS PIET RITLEF PASS ERMELO JOIN RETURN WITH PASSENGERS USING THE SAME ROUTE.  12.67 (XPRERCZ763220 - JOZINI TO JOHANNESBURG FOUTE.  12.68 (XPRERCZ763220 - JOZINI TO JOHANNESBURG FOUTE.  12.69 (XPRERCZ763220 - JOZINI TO JOHANNESBURG FOUTE.  12.60 (XPRERCZ763220 - JOZINI TO JOHANNESBURG FOUTE.  12.60 (XPRERCZ763220 - JOZINI TO JOHANNESBURG FOUTE.  12.61 (XPRERCZ763220 - JOZINI TO JOHANNESBURG FOUTE.  12.62 (XPRERCZ763220 - JOZINI TO JOHANNESBURG FOUTE.  12.65 (XPRERCZ763230 - JOZINI TO JOHANNESBURG FOUTE.  12.66 (XPRERCZ763230 - JOZINI TO JOHANNESBURG FOUTE.  12.67 (XPRERCZ763230 - JOZINI TO JOHANNESBURG FOUTE.  12.68 (XPRERCZ763230 - JOZINI TO JOHANNESBURG FOUTE.  12.69 (XPRERCZ763230 - JOZINI TO JOHANNESBURG FOUTE.  12.60 (XPRERCZ763230 - JOZINI TO JOHANNESBURG FOUTE.  12.60 (XPRERCZ7633318 - JOZINI TO MURIA FOUTE.  12.60 (XPRERCZ7633318 - JOZ	12.62	KZPRERC2762975 - JOZINI TO MTUBATUBA
FROM JOZINI TAXI BANK TURN LEFT INTO P522 TURN LEFT INTO N2 STRAIGHT PASS HLUHLUWE, MTUBATUBA STRAIGHT THEN TURN RIGHT INTO PAYS STRAIGHT AND TURN LEFT INTO MAIN ROAD THEN TURN RIGHT INTO TANNER ROAD UP TO B-MANK TAXI RANK AND RETURN WITH PASSENGERS USING THE SAME ROUTE.  12.64 KZPRERCZ783073 - JOZINI TO MIGHUZE  FROM JOZINI TAXI RANK LEFT INTO N2 TAKE LEFT INTO KINGFISH LEFT INTO KLEBE UP TO MKHUZE TAXI RANK AND RETURN WITH PASSENGERS USING THE SAME ROUTE.  12.65 KZPRERCZ783122 - JOZINI TO KWANGWANASE  FROM JOZINI TAXI RANK TURN RIGHT INTO P522 IN T-JUCTION TURN RIGHT INTO P443 STRAIGHT TO KWANGWANASE TAXI RANK AND RETURN WITH PASSENGERS USING THE SAME ROUTE.  12.66 KZPRERCZ783171 - JOZINI TO CATONVILLE  FROM JOZINI TAXI RANK TURN LEFT INTO P522 IN THE RIGHT INTO N2 STRAIGHT PASS PONCOLA STRAIGHT PASS PET RITIEF PASS ERMELO, JOIN N17 TURN RIGHT INTO N3 STRAIGHT, TURN LEFT INTO T6 29 STRAIGHT PASS KLERSDORP THEN TURN RIGHT INTO R23 UP TO CARLTONVILLE AND RETURN WITH PASSENGERS USING THE SAME ROUTE.  12.67 KZPRERCZ78320 - JOZINI TO JOANNESBURG  FROM JOZINI TAXI RANK TURN LEFT INTO P522 TURN RIGHT INTO N2 STRAIGHT INTO PONGOLA, PIET RETIEF TURN RIGHT TO R23, TURN LEFT TO WOORTHEKKERT OR BOOK TO STRAIGHT PASS PET RITIEF PASS ERMELO, JOIN N17 TURN RIGHT TINTO R23 UP TO CARLTONVILLE AND RETURN WITH PASSENGERS USING THE SAME ROUTE.  FROM JOZINI TAXI RANK TURN LEFT INTO P522 TURN RIGHT INTO N2 STRAIGHT INTO PONGOLA, PIET RETIEF TURN RIGHT TO R23, TURN LEFT TO VOORTHEKKERT TO BENON IN RANK, TURN LEFT TO TO BOOKSURG TURN RIGHT TO P82, OR TERMELO, JOIN N17 STRAIGHT THEN TURN RIGHT INTO R23 TURN RIGHT INTO R23 TURN RIGHT INTO R23 TURN LEFT TO TO SUCKE WAS TO THEN TURN RIGHT TO PAGE CUTY AND RETURN RIGHT TO NO COLMARASE TORN LEFT RATE TO SUCKE WAS TO PAGE CUTY AND RETURN RIGHT THE PASSENGERS.  JOZINI TO JOHANNESBURG (ALTERNATIVE)  FROM JOZINI TAXI RANK TURN LEFT INTO P522 TURN RIGHT INTO N2 STRAIGHT INTO P040CIA. PIET RETIFE TURN RIGHT TO R3 TURN LEFT TO MULRAY STREET R25 TO BETHAL TRICHARD, KINNOSE ALERDAR AND STRAIGHT TH		
PATS STRAIGHT AND TURN LEFT INTO MAIN ROUTE.  12.64 KZPRERC2783973 - JOZINI TO MKHUZE FROM JOZINI TAXI RANK LEFT INTO NZ TAKE LEFT INTO KINGFISH LEFT INTO KLEBE UP TO MKHUZE TAXI RANK AND RETURN WITH PASSENGERS USING THE SAME ROUTE.  12.65 KZPRERC2783122 - JOZINI TO KWANGWANASE FROM JOZINI TAXI RANK TURN RIGHT INTO PS22 IN T-JUCTION TURN RIGHT INTO P443 STRAIGHT TO KWANGWANASE TAXI RANK AND RETURN WITH PASSENGERS USING THE SAME ROUTE.  12.66 KZPRERC2783122 - JOZINI TO KWANGWANASE FROM JOZINI TAXI RANK TURN RIGHT INTO P522 IN T-JUCTION TURN RIGHT INTO P443 STRAIGHT TO KWANGWANASE TAXI RANK AND RETURN WIT PASSENGERS USING THE SAME ROUTE.  12.67 KZPRERC2783171 - JOZINI TO CALTONVILLE FROM JOZINI TAXI RANK TURN LEFT INTO F322, TURN RIGHT INTO N2 STRAIGHT PASS PONGOLA STRAIGHT PASS PIET RITIEF PASS ERMELO JOIN N17 TURN RIGHT INTO N3 STRAIGHT, TURN LEFT INTO F322 STRAIGHT PASS KLERSDORP THEN TURN RIGHT INTO R32 UP TO CARLTONVILLE AND RETURN WITH PASSENGERS USING THE SAME ROUTE.  12.67 KZPRERC2783220 - JOZINI TO JOHANNESBURG FROM JOZINI TAXI RANK TURN LEFT INTO P522 TURN RIGHT INTO N2 STRAIGHT INTO PONGOLA, PIET RETIEF TURN RIGHT TO R33, TURN LEFT TO WUDRAY STREET REY TO BETHAL, TRICHARD, KINGOSE DEVON SPRINGS, TURN RIGHT TOR P31, PAUL KRUGER HOOFWEG, TURN LEFT TO WOORTREKKER TO BENONI RANK, TURN LEFT TO R21 TO ROUSES WAND TURN RIGHT TOR P32, DIR RIGHT TOR R31 TO N3 STRAIGHT, TURN RIGHT TO R21 TOR R31 TO N3 STRAIGHT, TURN RIGHT TOR R31 TOR N3 STRAIGHT TURN R3 STRAIGHT, TURN RIGHT TOR R31 TOR N3 STRAIGHT TURN R3 STRAIGHT, TURN RIGHT TOR R31 TOR N3 STRAIGHT TURN R3 STRAIGHT, TURN R3 STRAIGHT, TURN R3 STRAIGHT TOR R31 TOR N3 STRAIGHT TOR R31 TOR N3 STRAIGHT TURN R3 STRAIGHT TURN R3 STRAIGHT TURN R3 STRAIGHT TURN R3 STRAIGHT TOR R31 TOR N3 STRAIGHT TOR R31 TOR N3 STRAIGHT TURN R3 STRAIGHT TURN R3 STRAIGHT TOR R31 TOR N3 STRAIGHT TURN R3 STRAIGHT TOR R31 TOR N3 STRAIGHT TOR R31 TOR N3 STRAIGHT TURN R3 STRAIGHT TOR R31 TOR N3 STRAIGHT TOR R31 TOR N3 STR	12.63	KZPRERC2763024 - JOZINI TO EMPANGENI
12.64 KZPRERC2763073 - JOZINI TO MKHUZE FROM JOZINI TAXI RANK LEFT INTO N2 TAKE LEFT INTO KINGFISH LEFT INTO KLEBE UP TO MKHUZE TAXI RANK AND RETURN WITH PASSENGERS USING THE SAME ROUTE.  12.65 KZPRERC2763122 - JOZINI TO KWANGWANASE FROM JOZINI TAXI RANK TURN RIGHT INTO PS22 IN T-JUCTION TURN RIGHT INTO P443 STRAIGHT TO KWANGWANASE TAXI RANK AND RETURN WITH PASSENGERS USING THE SAME ROUTE.  12.66 KZPRERC2763171 - JOZINI TO CALTONVILLE FROM JOZINI TAXI RANK TURN LEFT INTO P522 TURN RIGHT INTO N2 STRAIGHT PASS PONGOLA STRAIGHT PASS PIET RITIEF PASS ERMELO JOIN N17 TURN RIGHT INTO N3 STRAIGHT, TURN LEFT INTO R29 STRAIGHT PASS KLERSDORP THEN TURN RIGHT INTO R23 UP TO CARLTONVILLE AND RETURN WITH PASSENGERS USING THE SAME ROUTE.  12.67 KZPRERC2763220 - JOZINI TO JOHANNESBURG FROM JOZINI TAXI RANK TURN LEFT INTO P522 TURN RIGHT INTO N2 STRAIGHT INTO PONGOLA, PIET RETIEF TURN RIGHT TO R23, TURN LEFT TO MURRAY STREET R29 TO BEHAL, TRICHARD, KINROSE DEVON SPRINGS, TURN RIGHT RS1, PAUL KRUGER HOOFWEG, TURN LEFT TO VOORTBEKKER TO BENOBIN RANK, TURN LEFT INTO RISS K AND THEN TURN RIGHT SO BENOBIN RANK, TURN LEFT INTO RISS K AND THEN TURN RIGHT TO R29, OR THAN RIGHT TO R29, OR THAN RIGHT INTO M2 STRAIGHT INTO PONGOLA, PIET RETIEF TURN RIGHT TO TURN RIGHT INTO M2 STRAIGHT THEN TURN RIGHT TO REY OR THAN CITY AND RETURN OR TURN TO JOE SLOVO TURN LEFT TO WOLMMARANE TURN LEFT INTO RISSK AND THEN TURN RIGHT TO R29, OR THAN RIGHT WAS RIGHT RANK RIGHT TO REY OR THAN RIGHT TO R29, TURN RIGHT TO R29, OR THAN RIGHT RANK		P475 STRAIGHT AND TURN LEFT INTO MAIN ROAD THEN TURN RIGHT INTO TANNER ROAD UP TO B-RANK TAXI RANK AND RETURN WITH
USING THE SAME ROUTE.  12.65 XZPRERCZ763122 - JOZINI TO KWANGWANASE FROM JOZINI TAXI RANK TURN RIGHT INTO P522 IN T-JUCTION TURN RIGHT INTO P443 STRAIGHT TO KWANGWANASE TAXI RANK AND RETURN WIT PASSENGERS USING THE SAME ROUTE.  12.66 XZPRERCZ763171 - JOZINI TO CALTONVILLE FROM JOZINI TAXI RANK TURN LEFT INTO P522, TURN RIGHT INTO N2 STRAIGHT PASS PONGOLA STRAIGHT PASS PIET RITIEF PASS ERMELO JOIN N17 TURN RIGHT INTO N3 STRAIGHT, TURN LEFT INTO P29 STRAIGHT PASS KLERSDORP THEN TURN RIGHT INTO R23 UP TO CARLTONVILLE AND RETURN WITH PASSENGERS USING THE SAME ROUTE.  12.67 XZPRERCZ76320 - JOZINI TO JOHANNESBURG FROM JOZINI TAXI RANK TURN LEFT INTO P522 TURN RIGHT INTO N2 STRAIGHT INTO PONGOLA, PIET RETIEF TURN RIGHT TO R23, TURN LEFT TO WORTREKKER TO BENONI RANK, TURN LEFT TO R21 TO BOKSBURG TURN RIGHT TO R29, OR ERMELO JOIN N17 STRAIGHT THEN TURN RIGHT INTO N3 STRAIGHT, TURN RIGHT TO TO R25 TURN RIGHT TO R29, OR ERMELO JOIN N17 STRAIGHT THEN TURN RIGHT INTO N3 STRAIGHT, TURN RIGHT TO TO R25 TURN RIGHT TO R29, OR ERMELO JOIN N17 STRAIGHT THEN TURN RIGHT INTO N3 STRAIGHT, TURN RIGHT TO TO REST AND THEN RIGHT TO TO R29, OR ERMELO JOIN N17 STRAIGHT THEN TURN RIGHT INTO N3 STRAIGHT, TURN RIGHT TO WORTREKER TO BENONI RANK, TURN LEFT TO RIGHT TO REST AND THEN RIGHT TO TO R29, OR ERMELO JOIN N17 STRAIGHT THEN TURN RIGHT TO JOHANNESBURG (ALTERNATIVE)  FROM JOZINI TAXI RANK TURN LEFT INTO PS22 TURN RIGHT INTO N2 STRAIGHT INTO PONGOLA, PIET RETIEF TURN RIGHT TO R23, TURN LEFT R21 THEN TURN RIGHT THIS TURN RIGHT TO TURN RIGHT TO TURN RIGHT TO STRAIGHT TO TO STRAIGHT TO THE RIGHT TO THE RIGHT TO TO PARK CITY IN JOHANNESBURG ON TURN LEFT TO MOLDING THE SAME ROUTE.  12.60 XZPRERCZ96396 - JOZINI TOXINI TOXINI PESSENGERS USING THE SAME ROUTE.  12.7	12.64	
12.65 KZPRERC2763122 - JOZINI TO KWANGWANASE FROM JOZINI TAXI RANK TURN RIGHT INTO P522 IN T-JUCTION TURN RIGHT INTO P443 STRAIGHT TO KWANGWANASE TAXI RANK AND RETURN WIT PASSENGERS USING THE SAME ROUTE.  12.66 KZPRERC2763171 - JOZINI TO CALTOWILLE FROM JOZINI TAXI RANK TURN LEFT INTO P522 TURN RIGHT INTO N2 STRAIGHT PASS PONGOLA STRAIGHT PASS PIET RITIEF PASS ERMELO JOIN NYT TURN RIGHT INTO N2 STRAIGHT, TURN LEFT INTO P329 STRAIGHT PASS KLERSDORP THEN TURN RIGHT INTO R23 UP TO CARLTOWILLE AND RETURN WITH PASSENGERS USING THE SAME ROUTE.  12.67 KZPRERC2763220 - JOZINI TO JOHANNESBURG FROM JOZINI TAXI RANK TURN LEFT INTO P322 TURN RIGHT INTO N2 STRAIGHT PASS PONGOLA STRAIGHT INTO P23 UP TO CARLTOWILLE AND RETURN WITH PASSENGERS USING THE SAME ROUTE.  12.67 ROM JOZINI TAXI RANK TURN LEFT INTO P325 TURN RIGHT INTO N2 STRAIGHT INTO PONGOLA, PIET RETIEF TURN RIGHT TO JOHANNESBURG FROM JOZINI TAXI RANK TURN LEFT INTO P325 TURN RIGHT INTO N2 STRAIGHT INTO PONGOLA, PIET RETIEF TURN RIGHT TO P32, TURN LEFT TO WORTHSEKKER TO BENON RANK. TURN LEFT TO TO R21 TO BOKSSURG TURN RIGHT TOR 2, PAREMELO JOIN N1Y STRAIGHT THEN TURN RIGHT INTO N3 STRAIGHT, TURN RIGHT INTO M2, TURN LEFT INTO RISSIK AND THEN TURN RIGHT DEVILLIERS TO PARK CITY AND RETURN OR TURN TO JOE SLOVO TURN LEFT INTO RISSIK AND THEN TURN RIGHT DEVILLIERS TO PARK CITY AND RETURN WITH PASSENGERS.  10.21NI TO JOHANNESBURG (ALTERNATIVE)  FROM JOZINI TAXI RANK TURN LEFT INTO P522 TURN RIGHT INTO N2 STRAIGHT INTO PONGOLA, PIET RETIEF TURN RIGHT TO R23, TURN LEFT R21 THEN TURN RIGHT B11, TURN RIGHT B11, TURN RIGHT B11, TURN RIGHT B11, TURN RIGHT B12 TURN RIGHT B12 TURN RIGHT B11, TURN RIGHT B11, TURN RIGHT B12 TURN RIGHT B12 TURN RIGHT B13 TURN RIGHT B13 TURN RIGHT B13 TURN RIGHT B14 TURN RIGHT B14 TURN RIGHT B14 TURN RIGHT B14 TURN RIGHT B15 TURN RIGHT B17 TO WOLMANNE AND TURN LEFT TO RISSIK TURN RIGHT B17 TO PARK CITY IN JOHANNESBURG ON TURN LEFT JOE SLOVO, TURN LEFT TO WOLMANNE AND TURN LEFT TO THE RIGHT B17 TO PARK CITY IN JOHANNESBURG ON TURN LEFT JOE SENON THE SA		
PASSENGERS USING THE SAME ROUTE.  12.66 KZPRERC2763171 - JOZINI TO CALTONVILLE FROM JOZINI TAXI RANK TURN LEFT INTO P522. TURN RIGHT INTO N2 STRAIGHT PASS PONGOLA STRAIGHT PASS PIET RITIEF PASS ERMELO JOIN N17 TURN RIGHT INTO N3 STRAIGHT, TURN LEFT INTO P29 STRAIGHT PASS KLERSDORP THEN TURN RIGHT INTO R23 UP TO CARLTONVILLE AND RETURN WITH PASSENGERS USING THE SAME ROUTE.  12.67 KZPRERC2763220 - JOZINI TO JOHANNESBURG FROM JOZINI TAXI RANK TURN LEFT INTO P522 TURN RIGHT INTO N2 STRAIGHT INTO PONGOLA, PIET RETIEF TURN RIGHT TO R23, TURN LEFT TO MURRAY STREET P20 TO SETNALL, TRICHARD, KURNOSC DEVON SPRINGS. TURN RIGHT RS1, PAUL KRUGER HOOFWEG, TURN LEFT TO WOORTREKKER TO BENONI RANK, TURN LEFT TO R21 TO BOXGSURG TURN RIGHT TO R29, OR EMBELO JOIN N17 STRAIGHT TURN RIGHT INTO N2 STRAIGHT. TURN RIGHT TO BENONI RANK, TURN LEFT TO R21 TO BOXGSURG TURN RIGHT TO R29, OR EMBELO JOIN N17 STRAIGHT THEN TURN RIGHT INTO N3 STRAIGHT, TURN RIGHT FIRT NO R21 TO BENONI RANK, TURN LEFT TO R21 TO BOXGSURG TURN RIGHT TO R29, OR EMBELO JOIN N17 STRAIGHT THEN TURN RIGHT TO THE N2 TO BENONI RANK, TURN LEFT THO R21 TO R21 TO BOXGSURG TURN RIGHT TO P29, OR EMBELO JOIN N17 STRAIGHT THEN TURN RIGHT TO BENONI RANK AND THEN TURN RIGHT TO R29. OR EMBELO JOIN N17 STRAIGHT THEN TURN RIGHT TO BENONI RANK AND THEN TURN RIGHT TO P29. OR EMBELO JOIN N17 STRAIGHT THEN TURN RIGHT TO THEN RIGHT TO R21 TURN RIGHT TO N2 STRAIGHT INTO P3 OR EMBELO JOIN N17 STRAIGHT THEN TURN RIGHT TO THEN RIGHT TO P3 OR TURN LEFT TO WOLMARANE TURN RIGHT TO P3 OR TURN LEFT TO P3 OR TURN LEFT TO BENONI RESTOR THE RATE TO WOORTREKKER STRAIGHT TO BENONI RESTOR THE TO WOORTREKKER STRAIGHT TO BENONI RAY RANK TURN TO P3 OR TURN LEFT TO WOORTREKKER STRAIGHT TO BENONI RESTOR TO SECONI RESTOR TO SECONI RAY RANK TURN RIGHT INTO RIGHT RIGHT STOR STRAIGHT AND TURN RIGHT STOR OR TURN LEFT TO WOORTREKKER STRAIGHT TO BENONI TAX RANK TURN LEFT INTO NORGOMA TAXI RAN BENONI THE SAME ROUTE.  12.69 KZPRERC2763369 - JOZINI TO ULUNDI FROM JOZINI TAXI RANK TURN LEFT INTO P522, TURN LEFT INTO N	12.65	
FROM JOZINI TAXI RANK TURN LEFT INTO P522, TURN RIGHT INTO N2 STRAIGHT PASS PONGOLA STRAIGHT PASS PIET RITIEF PASS ERMELO JOIN N17 TURN RIGHT INTO N3 STRAIGHT, TURN LEFT INTO R29 STRAIGHT PASS KLERSDORP THEN TURN RIGHT INTO R29 UP TO CARLTONVILLE AND RETURN WITH PASSENGERS USING THE SAME ROUTE.  12.67  KZPRERC2763220 - JOZINI TO JOHANNESBURG  FROM JOZINI TAXI RANK TURN LEFT INTO P522 TURN RIGHT INTO N2 STRAIGHT INTO PONGOLA, PIET RETIEF TURN RIGHT TO R29, TURN LEFT TO MURRAY STREET R29 TO BETHAL, TRICHARD, KINROSE DEVON SPRINGS, TURN RIGHT R19 PAUL KRUGER HOOFWEG, TURN LEFT TO WOORTREKKER TO BENONI RANK, TURN LEFT TO R21 TO BOKSBURG TURN RIGHT TO R29, OR BRIELO JOIN N17 STRAIGHT THEN TURN RIGHT INTO N3 STRAIGHT. TURN RIGHT TO R29, TO REMELO JOIN N17 STRAIGHT THEN TURN RIGHT INTO N3 STRAIGHT. TURN RIGHT TO R29, TO REMELO JOIN N17 STRAIGHT THEN TURN RIGHT INTO N3 STRAIGHT. TURN RIGHT TO R29, OR BRIELO JOIN N17 STRAIGHT THEN TURN RIGHT INTO N3 STRAIGHT. TURN RIGHT RETURN RIGHT TO R29. TURN RIGHT TO R29, OR BRIELO JOIN N17 STRAIGHT THEN TURN RIGHT ON JUNIOR STRAIGHT THEN TURN RIGHT TO SELVIN RIGHT TO PONGOLA, PIET RETIEF TURN RIGHT TO R23, TURN RIGHT TO RED RIGHT TO RED RIGHT TO BENONI R29 TURN LEFT TO WOORTREKKER STRAIGHT TO BENONI R29 TURN LEFT TO WOORTREKKER STRAIGHT TO BENONI R29 TURN LEFT TO WOORTREKKER STRAIGHT TO BENONI R29 TURN LEFT TO WOOLMARNE AND TURN LEFT HARRISSION TO DE VILLIES TO PARK CITY IN JOHANNESBURG ON TURN LEFT JOH SULVIN RIGHT INTO R618, TURN RIGHT INTO R66 STRAIGHT AND TURN RIGHT FROM JOZINI TAXI RANK TURN LEFT INTO P522 TURN LEFT INTO N2 THEN TURN RIGHT INTO R618, TURN RIGHT INTO R66 STRAIGHT AND TURN RIGHT FROM JOZINI TAXI RANK TURN LEFT INTO P522, TURN LEFT INTO N2 THEN TURN RIGHT INTO R618, TURN RIGHT INTO R66 UP TO NONGOMA FROM JOZINI TAXI RANK TURN LEFT INTO P522, TURN LEFT INTO N2 THEN TURN RIGHT INTO P450 UP TO HLABISA TAXI RANK DROP OFF AND		FROM JOZINI TAXI RANK TURN RIGHT INTO P522 IN T-JUCTION TURN RIGHT INTO P443 STRAIGHT TO KWANGWANASE TAXI RANK AND RETURN WITH PASSENGERS USING THE SAME ROUTE.
N17 TURN RIGHT INTO N3 STRAIGHT, TURN LEFT INTO R29 STRAIGHT PASS KLERSDORP THEN TURN RIGHT INTO R23 UP TO CARLTONVILLE AND RETURN WITH PASSENGERS USING THE SAME ROUTE.  12.67  KZPRERC2763220 - JOZINI TO JOHANNESBURG  FROM JOZINI TAXI RANK TURN LEFT INTO PS22 TURN RIGHT INTO N2 STRAIGHT INTO PONGOLA, PIET RETIEF TURN RIGHT TO R23, TURN LEFT TO WORTHERKER TO BETHAL, TRICHARD, KINROSE DEVON SPRINGS, TURN RIGHT R51, PAUL KRUGER HOOFWEG, TURN LEFT TO YOORTHEKKER TO BENONI RANK, TURN LEFT TO R21 TO BOKSBURG TURN RIGHT TO R29, OR ERMELD JOIN NT STRAIGHT THEN TURN RIGHT INTO N3 STRAIGHT, TURN RIGHT INTO M2, TURN LEFT INTO RISSIK AND THEN TURN RIGHT DEVILLIERS TO PARK CITY AND RETURN OR TURN TO JOE SLOVO TURN LEFT TO WOUNDAMANE TURN LEFT HARRISSON TURN LEFT DEVILLIERS TO PARK CITY AND RETURN WITH PASSENGERS.  JOZINI TO JOHANNESBURG (ALTERNATIVE)  FROM JOZINI TAXI RANK TURN LEFT INTO PS22 TURN RIGHT INTO N2 STRAIGHT INTO PONGOLA, PIET RETIEF TURN RIGHT TO R23, TURN LEFT R21 THEN TURN RIGHT FOR M3, TURN LEFT R29 TO BETHAL, TRICHARD, KIROS ALENDRA AND SPRINGS N17 TURN RIGHT INTO WAS ALANDRA M3 SPRINGS N17 TURN RIGHT TO BENONI TAX RANK TURN TO PIANTATION STREET RW2, TURN LEFT TO BENONI R29 TURN LEFT TO VOORTHEKKER STRAIGHT TO BENONI TAX RANK TURN TO PIANTATION STREET RW2, TURN LEFT TO BENONI R29 TURN LEFT TO VOORTHEKKER STRAIGHT TO BENONI TAX RANK TURN TO PIANTATION STREET RW2, TURN LEFT TO BENONI TO WOOTH TAX RANK TURN TO PIANTATION STREET RW2, TURN LEFT TO BENONI TAX RANK CITY IN JOHANNESBURG OR TURN LEFT JOE SLOVO, TURN LEFT TO WOOTHTEKKER STRAIGHT AND TURN RIGHT SAME ROUTES.  12.68  KZPRERC2763969 - JOZINI TO ULUNDI  FROM JOZINI TAXI RANK TURN LEFT INTO PS22 TURN LEFT INTO N2 THEN TURN RIGHT INTO R618, TURN RIGHT INTO R66 STRAIGHT AND TURN RIGHT DAY DAY DEVELOPED AND RETURN WITH PASSENGERS USING THE SAME ROUTE.  12.69  KZPRERC2763318 - JOZINI TO NONGOMA  FROM JOZINI TAXI RANK TURN LEFT INTO PS22, TURN LEFT INTO N2 THEN TURN RIGHT INTO NO NAME ROAD GRAVELL ROAD UP TO GOLELA AND RETURN WITH PASSENGERS USING THE SAME ROUT	12.66	KZPRERC2763171 - JOZINI TO CALTONVILLE
12.67   KZPRERC2783220 - JOZINI TO JOHANNESBURG   FROM JOZINI TAXI RANK TURN LEFT INTO PS22 TURN RIGHT INTO N2 STRAIGHT INTO PONGOLA, PIET RETIEF TURN RIGHT TO R23, TURN LEFT TO MURRAY STREET R29 TO BETHAL, TRICHARD, KINROSE DEVON SPRINGS, TURN RIGHT TO R29, OR ERMELO JOIN NT/STRAIGHT THEN TURN RIGHT INTO N2 STRAIGHT TIREN TURN RIGHT INTO N3 STRAIGHT, TURN RIGHT INTO M2, TURN LEFT TO R21 TO BOKSBURG TURN RIGHT TO R29, OR ERMELO JOIN NT/STRAIGHT THEN TURN RIGHT INTO N3 STRAIGHT, TURN RIGHT INTO M2, TURN LEFT HINTO RISSIK AND THEN TURN RIGHT DEVILLIERS TO PARK CITY AND RETURN OR TURN TO JOE SLOVO TURN LEFT TO WOLMARANE TURN LEFT HARRISSON TURN LEFT DEVILLIERS TO PARK CITY AND RETURN WITH PASSENGERS.  JOZINI TO JOHANNESBURG (ALTERNATIVE)  FROM JOZINI TAXI RANK TURN LEFT INTO PS22 TURN RIGHT INTO N2 STRAIGHT INTO PONGOLA, PIET RETIEF TURN RIGHT TO P23, TURN LEFT R21 THEN TURN RIGHT RITH RIFTAUL RETURN RIGHT TO MURRAY STREET R29 TO BETHAL, TRICHARD, KINROSE ALLENDAR AND SPRINGS N17 TURN RIGHT VYFOELAN R29, TURN RIGHT RS1PAUL KRUGER HOOFWEG TURN LEFT TO BENON R29 TURN LEFT TO VOORTREKKER STRAIGHT TO BENON! TAX RANK TURN TO PIANTATION STREET M2, TURN LEFT TO RISK TURN RIGHT DEVILLIES TO PARK CITY IN JOHANNESBURG OR TURN LEFT JOE SLOVO, TURN LEFT TO WOORTREKKER STRAIGHT TO BENON! TAX RANK TURN TO PIANTATION STREET M2, TURN LEFT HARRISSION TO DE VILLIES TO PARK CITY IN JOHANNESBURG AND RETURN WITH PASSENGE! USING THE SAME ROUTES.  12.68 KZPERC2763318 - JOZINI TO ULUNDI  FROM JOZINI TAXI RANK TURN LEFT INTO P522 TURN LEFT INTO N2 THEN TURN RIGHT INTO R618, TURN RIGHT INTO R66 STRAIGHT AND TURN RIGHT RAY DROP OFF AND RETURN WITH PASSENGERS USING THE SAME ROUTE.  12.70 KZPERC2763318 - JOZINI TO NONGOMA FROM JOZINI TAXI RANK TURN LEFT INTO P522. TURN LEFT INTO N2 THEN TURN RIGHT INTO P450 UP TO HLABISA TAXI RANK DROP OFF AND RETURN WITH PASSENGERS USING THE SAME ROUTE.  12.71 KZPRERC2763416 - JOZINI TO HLABISA  FROM JOZINI TAXI RANK TURN LEFT INTO P522, TURN RIGHT INTO N2 AND TURN RIGHT INTO NO NAME ROAD GRAVELL ROAD UP T		N17 TURN RIGHT INTO N3 STRAIGHT, TURN LEFT INTO R29 STRAIGHT PASS KLERSDORP THEN TURN RIGHT INTO R23 UP TO CARLTONVILLE AND
MURRAY STREET R29 TO BETHAL, TRICHARD, KINROSE DEVON SPRINGS, TURN RIGHT TS1, PAUL KRUGER HOOFWEG, TURN LEFT TO VOORTREKKER TO BENON IN ANS, TURN LEFT TO R21 TO BOXSBURG TURN RIGHT TO R29, OR ERMELO JOIN N1 STRAIGHT THEN TURN RIGHT INTO N2, TURN LEFT INTO R125 IN TO R27 TO REMELO JOIN N1 STRAIGHT THEN TURN RIGHT INTO N2 STRAIGHT, TURN RIGHT INTO N2, TURN LEFT TO WOLMARANE TURN LEFT HARRISSON TURN LEFT DEVILLIERS TO PARK CITY AND RETURN WITH PASSENGERS.  JOZINI TO JOHANNESBURG (ALTERNATIVE)  FROM JOZINI TAXI RANK TURN LEFT INTO PS22 TURN RIGHT INTO N2 STRAIGHT INTO PONGOLA, PIET RETIEF TURN RIGHT TO R23, TURN LEFT R21 THEN TURN RIGHT INT. TURN LEFT TO MURRAY STREET R29 TO BETHAL, TRICHARD, KINROSE ALENDRA AND SPRINGS N17 TURN RIGHT VYFOELAAN R29, TURN RIGHT FS17AUL KRUGER HOOFWEG TURN LEFT TO BENONI R29 TURN LEFT TO COORTREKKER STRAIGHT TO BENONI TAX RANK TURN TO PIANTATION STREET M2, TURN LEFT TO RISSIK TURN RIGHT DEVILLIES TO PARK CITY IN JOHANNESBURG OR TURN LEFT JOE SLOVO, TURN LEFT TO WOLMARNE AND TURN LEFT TO RISSIK TURN RIGHT DEVILLIES TO PARK CITY IN JOHANNESBURG OR TURN LEFT JOE SLOVO, TURN LEFT TO WOLMARNE AND TURN LEFT INTO DEVILLIES TO PARK CITY IN JOHANNESBURG AND RETURN WITH PASSENGEI USING THE SAME ROUTES.  12.68  KZPRERC2763269 - JOZINI TO ULUNDI  FROM JOZINI TAXI RANK TURN LEFT INTO P522 TURN LEFT INTO N2 THEN TURN RIGHT INTO R618, TURN RIGHT INTO R66 STRAIGHT AND TURN RIGHT AGAIN IN PRINCESS MAGOGO UP TO ULUNDI TAXI RANK DROP OFF AND RETURN WITH PASSENGERS USING THE SAME ROUTE.  12.70  KZPRERC2763318 - JOZINI TO NLABISA  FROM JOZINI TAXI RANK TURN LEFT INTO P522, TURN LEFT INTO N2 THEN TURN RIGHT INTO R618, TURN RIGHT INTO R66 UP TO NONGOMA TAXI RAN DROP OFF AND RETURN WITH PASSENGERS USING THE SAME ROUTE.  12.71  KZPRERC2763316 - JOZINI TO HLABISA  FROM JOZINI TAXI RANK TURN LEFT INTO P522, TURN RIGHT INTO N2 AND TURN RIGHT INTO NO NAME ROAD GRAVELL ROAD UP TO GOLELA AND RETURN WITH PASSENGERS USING THE SAME ROUTE.  12.72  KZPRERC2763466 - JOZINI TO STANGER  FROM JOZINI TAXI RANK TURN LEFT INT	12.67	
FROM JOZINI TAXI RANK TURN LEFT INTO P522 TURN RIGHT INTO N2 STRAIGHT INTO PONGOLA, PIET RETIEF TURN RIGHT TO R23, TURN LEFT R21 THEN TURN RIGHT R11, TURN LEFT TO MURRAY STREET R29 TO BETHAL, TRICHARD, KINROSE ALENDRA AND SPRINGS N17 TURN RIGHT VYFDELAAN R29, TURN RIGHT R51PAUL KRUGER HOOFWEG TURN LEFT TO BENONI R29 TURN LEFT TO VOORTREKKER STRAIGHT TO BENONI TAX RANK TURN TO PIANTATION STREET M2, TURN LEFT TO RISSIK TURN RIGHT DEVILLIES TO PARK CITY IN JOHANNESBURG OR TURN LEFT JOE SLOVO, TURN LEFT TO WOLMARNE AND TURN LEFT HARRISSION TO DE VILLIES TO PARK CITY IN JOHANNESBURG AND RETURN WITH PASSENGEI USING THE SAME ROUTES.  12.68  KZPRERC2763269 - JOZINI TO ULUNDI FROM JOZINI TAXI RANK TURN LEFT INTO P522 TURN LEFT INTO N2 THEN TURN RIGHT INTO R618, TURN RIGHT INTO R66 STRAIGHT AND TURN RIG AGAIN IN PRINCESS MAGOGO UP TO ULUNDI TAXI RANK DROP OFF AND RETURN WITH PASSENGERS USING THE SAME ROUTE.  12.69  KZPRERC2763318 - JOZINI TO NONGOMA FROM JOZINI TAXI RANK TURN LEFT INTO P522, TURN LEFT ON N2 THEN TURN RIGHT INTO R618, TURN RIGHT INTO R66 UP TO NONGOMA TAXI RAN DROP OFF AND RETURN WITH PASSENGERS USING THE SAME ROUTE.  12.70  KZPRERC2763367 - JOZINI TO HLABISA FROM JOZINI TAXI RANK TURN LEFT INTO P522, TURN LEFT INTO N2 THEN TURN RIGHT INTO P450 UP TO HLABISA TAXI RANK DROP OFF AND RETURN WITH PASSENGERS USING THE SAME ROUTE.  12.71  KZPRERC2763416 - JOZINI TO GOLELA FROM JOZINI TAXI RANK TURN LEFT INTO P522, TURN RIGHT INTO N2 AND TURN RIGHT INTO NO NAME ROAD GRAVELL ROAD UP TO GOLELA AND RETURN USING THE SAME ROUTE.  12.72  KZPRERC2763466 - JOZINI TO STANGER FROM JOZINI TAXI RANK TURN LEFT INTO P522, TURN RIGHT INTO N2 STRAIGHT THEN TURN LEFT INTO NO NAME ROAD AND TURN LEFT INTO P522, TURN RIGHT INTO N2 STRAIGHT THEN TURN LEFT INTO NO NAME ROAD AND TURN LEFT INTO		MURRAY STREET R29 TO BETHAL, TRICHARD, KINROSE DEVON SPRINGS, TURN RIGHT R51, PAUL KRUGER HOOFWEG, TURN LEFT TO VOORTREKKER TO BENONI RANK, TURN LEFT TO R21 TO BOKSBURG TURN RIGHT TO R29, OR ERMELO JOIN N17 STRAIGHT THEN TURN RIGHT INTO N3 STRAIGHT, TURN RIGHT INTO M2, TURN LEFT INTO RISSIK AND THEN TURN RIGHT DEVILLIERS TO PARK CITY AND RETURN OR TURN TO JOE
THEN TURN RIGHT R11, TURN LEFT TO MURRAY STREET R29 TO BETHAL, TRICHARD, KINROSE ALENDRA AND SPRINGS N17 TURN RIGHT VYFDELAAN RIGHT R51PAUL KRUGER HOOFWEG TURN LEFT TO BENONI R29 TURN LEFT TO VOORTREKKER STRAIGHT TO BENONI TAX RANK TURN TO PIANTATION STREET M2, TURN LEFT TO RISSIK TURN RIGHT DEVILLIES TO PARK CITY IN JOHANNESBURG OR TURN LEFT JOE SLOVO, TURN LEFT TO WOLMARNE AND TURN LEFT TO RISSIK TURN RIGHT DEVILLIES TO PARK CITY IN JOHANNESBURG OR TURN LEFT JOE SLOVO, TURN LEFT TO WOLMARNE AND TURN LEFT HARRISSION TO DE VILLIES TO PARK CITY IN JOHANNESBURG AND RETURN WITH PASSENGEI USING THE SAME ROUTES.  12.68 KZPRERC2763269 - JOZINI TO ULUNDI FROM JOZINI TAXI RANK TURN LEFT INTO P522 TURN LEFT INTO N2 THEN TURN RIGHT INTO R618, TURN RIGHT INTO R66 STRAIGHT AND TURN RIG AGAIN IN PRINCESS MAGOGO UP TO ULUNDI TAXI RANK DROP OFF AND RETURN WITH PASSENGERS USING THE SAME ROUTE.  12.69 KZPRERC2763318 - JOZINI TO NONGOMA FROM JOZINI TAXI RANK TURN LEFT INTO P522, TURN LEFT ON N2 THEN TURN RIGHT INTO R618, TURN RIGHT INTO R66 UP TO NONGOMA TAXI RAND DROP OFF AND RETURN WITH PASSENGERS USING THE SAME ROUTE.  12.70 KZPRERC2763367 - JOZINI TO HLABISA FROM JOZINI TAXI RANK TURN LEFT INTO P522, TURN LEFT INTO N2 THEN TURN RIGHT INTO P450 UP TO HLABISA TAXI RANK DROP OFF AND RETURN WITH PASSENGERS USING THE SAME ROUTE.  12.71 KZPRERC2763416 - JOZINI TO GOLELA FROM JOZINI TAXI RANK TURN LEFT INTO P522, TURN RIGHT INTO N2 AND TURN RIGHT INTO NO NAME ROAD GRAVELL ROAD UP TO GOLELA AND RETURN USING THE SAME ROUTE.  12.72 KZPRERC2763465 - JOZINI TO STANGER FROM JOZINI TAXI RANK TURN LEFT INTO P522, TURN RIGHT INTO N2 STRAIGHT THEN TURN LEFT INTO NO NAME ROAD AND TURN LEFT INTO		JOZINI TO JOHANNESBURG (ALTERNATIVE)
FROM JOZINI TAXI RANK TURN LEFT INTO P522 TURN LEFT INTO N2 THEN TURN RIGHT INTO R618, TURN RIGHT INTO R66 STRAIGHT AND TURN RIGAGAIN IN PRINCESS MAGOGO UP TO ULUNDI TAXI RANK DROP OFF AND RETURN WITH PASSENGERS USING THE SAME ROUTE.  12.69 KZPRERC2763318 - JOZINI TO NONGOMA FROM JOZINI TAXI RANK TURN LEFT INTO P522, TURN LEFT ON N2 THEN TURN RIGHT INTO R618, TURN RIGHT INTO R66 UP TO NONGOMA TAXI RAND DROP OFF AND RETURN WITH PASSENGERS USING THE SAME ROUTE.  12.70 KZPRERC2763367 - JOZINI TO HLABISA FROM JOZINI TAXI RANK TURN LEFT INTO P522, TURN LEFT INTO N2 THEN TURN RIGHT INTO P450 UP TO HLABISA TAXI RANK DROP OFF AND RETURN WITH PASSENGERS USING THE SAME ROUTE.  12.71 KZPRERC2763416 - JOZINI TO GOLELA FROM JOZINI TAXI RANK TURN LEFT INTO P522, TURN RIGHT INTO N2 AND TURN RIGHT INTO NO NAME ROAD GRAVELL ROAD UP TO GOLELA AND RETURN USING THE SAME ROUTE.  12.72 KZPRERC2763465 - JOZINI TO STANGER FROM JOZINI TAXI RANK TURN LEFT INTO P522, TURN RIGHT INTO N2 STRAIGHT THEN TURN LEFT INTO NO NAME ROAD AND TURN LEFT INTO		THEN TURN RIGHT R11, TURN LEFT TO MURRAY STREET R29 TO BETHAL, TRICHARD, KINROSE ALENDRA AND SPRINGS N17 TURN RIGHT VYFDELAAN R29, TURN RIGHT R51PAUL KRUGER HOOFWEG TURN LEFT TO BENONI R29 TURN LEFT TO VOORTREKKER STRAIGHT TO BENONI TAXI RANK TURN TO PIANTATION STREET M2, TURN LEFT TO RISSIK TURN RIGHT DEVILLIES TO PARK CITY IN JOHANNESBURG OR TURN LEFT JOE SLOVO, TURN LEFT TO WOLMARNE AND TURN LEFT HARRISSION TO DE VILLIES TO PARK CITY IN JOHANNESBURG AND RETURN WITH PASSENGERS
AGAIN IN PRINCESS MAGOGO UP TO ULUNDI TAXI RANK DROP OFF AND RETURN WITH PASSENGERS USING THE SAME ROUTE.  12.69 KZPRERC2763318 - JOZINI TO NONGOMA FROM JOZINI TAXI RANK TURN LEFT INTO P522, TURN LEFT ON N2 THEN TURN RIGHT INTO R618, TURN RIGHT INTO R66 UP TO NONGOMA TAXI RANDROP OFF AND RETURN WITH PASSENGERS USING THE SAME ROUTE.  12.70 KZPRERC2763367 - JOZINI TO HLABISA FROM JOZINI TAXI RANK TURN LEFT INTO P522, TURN LEFT INTO N2 THEN TURN RIGHT INTO P450 UP TO HLABISA TAXI RANK DROP OFF AND RETURN WITH PASSENGERS USING THE SAME ROUTE.  12.71 KZPRERC2763416 - JOZINI TO GOLELA FROM JOZINI TAXI RANK TURN LEFT INTO P522, TURN RIGHT INTO N2 AND TURN RIGHT INTO NO NAME ROAD GRAVELL ROAD UP TO GOLELA AND RETURN USING THE SAME ROUTE.  12.72 KZPRERC2763465 - JOZINI TO STANGER FROM JOZINI TAXI RANK TURN LEFT INTO P522, TURN RIGHT INTO N2 STRAIGHT THEN TURN LEFT INTO NO NAME ROAD AND TURN LEFT INTO	12.68	KZPRERC2763269 - JOZINI TO ULUNDI
FROM JOZINI TAXI RANK TURN LEFT INTO P522, TURN LEFT ON N2 THEN TURN RIGHT INTO R618, TURN RIGHT INTO R66 UP TO NONGOMA TAXI RANDOP OFF AND RETURN WITH PASSENGERS USING THE SAME ROUTE.  12.70 KZPRERC2763367 - JOZINI TO HLABISA FROM JOZINI TAXI RANK TURN LEFT INTO P522, TURN LEFT INTO N2 THEN TURN RIGHT INTO P450 UP TO HLABISA TAXI RANK DROP OFF AND RETURN WITH PASSENGERS USING THE SAME ROUTE.  12.71 KZPRERC2763416 - JOZINI TO GOLELA FROM JOZINI TAXI RANK TURN LEFT INTO P522, TURN RIGHT INTO N2 AND TURN RIGHT INTO NO NAME ROAD GRAVELL ROAD UP TO GOLELA AND RETURN USING THE SAME ROUTE.  12.72 KZPRERC2763465 - JOZINI TO STANGER FROM JOZINI TAXI RANK TURN LEFT INTO P522, TURN RIGHT INTO N2 STRAIGHT THEN TURN LEFT INTO NO NAME ROAD AND TURN LEFT INTO		FROM JOZINI TAXI RANK TURN LEFT INTO P522 TURN LEFT INTO N2 THEN TURN RIGHT INTO R618, TURN RIGHT INTO R66 STRAIGHT AND TURN RIGHT AGAIN IN PRINCESS MAGOGO UP TO ULUNDI TAXI RANK DROP OFF AND RETURN WITH PASSENGERS USING THE SAME ROUTE.
DROP OFF AND RETURN WITH PASSENGERS USING THE SAME ROUTE.  12.70 KZPRERC2763367 - JOZINI TO HLABISA  FROM JOZINI TAXI RANK TURN LEFT INTO P522, TURN LEFT INTO N2 THEN TURN RIGHT INTO P450 UP TO HLABISA TAXI RANK DROP OFF AND RETURN WITH PASSENGERS USING THE SAME ROUTE.  12.71 KZPRERC2763416 - JOZINI TO GOLELA  FROM JOZINI TAXI RANK TURN LEFT INTO P522, TURN RIGHT INTO N2 AND TURN RIGHT INTO NO NAME ROAD GRAVELL ROAD UP TO GOLELA AND RETURN USING THE SAME ROUTE.  12.72 KZPRERC2763465 - JOZINI TO STANGER  FROM JOZINI TAXI RANK TURN LEFT INTO P522, TURN RIGHT INTO N2 STRAIGHT THEN TURN LEFT INTO NO NAME ROAD AND TURN LEFT INTO	12.69	KZPRERC2763318 - JOZINI TO NONGOMA
FROM JOZINI TAXI RANK TURN LEFT INTO P522, TURN LEFT INTO N2 THEN TURN RIGHT INTO P450 UP TO HLABISA TAXI RANK DROP OFF AND RETURN WITH PASSENGERS USING THE SAME ROUTE.  12.71 KZPRERC2763416 - JOZINI TO GOLELA FROM JOZINI TAXI RANK TURN LEFT INTO P522, TURN RIGHT INTO N2 AND TURN RIGHT INTO NO NAME ROAD GRAVELL ROAD UP TO GOLELA AND RETURN USING THE SAME ROUTE.  12.72 KZPRERC2763465 - JOZINI TO STANGER FROM JOZINI TAXI RANK TURN LEFT INTO P522, TURN RIGHT INTO N2 STRAIGHT THEN TURN LEFT INTO NO NAME ROAD AND TURN LEFT INTO		FROM JOZINI TAXI RANK TURN LEFT INTO P522, TURN LEFT ON N2 THEN TURN RIGHT INTO R618, TURN RIGHT INTO R66 UP TO NONGOMA TAXI RANK DROP OFF AND RETURN WITH PASSENGERS USING THE SAME ROUTE.
RETURN WITH PASSENGERS USING THE SAME ROUTE.  12.71 KZPRERC2763416 - JOZINI TO GOLELA FROM JOZINI TAXI RANK TURN LEFT INTO P522, TURN RIGHT INTO N2 AND TURN RIGHT INTO NO NAME ROAD GRAVELL ROAD UP TO GOLELA AND RETURN USING THE SAME ROUTE.  12.72 KZPRERC2763465 - JOZINI TO STANGER FROM JOZINI TAXI RANK TURN LEFT INTO P522, TURN RIGHT INTO N2 STRAIGHT THEN TURN LEFT INTO NO NAME ROAD AND TURN LEFT INTO	12.70	KZPRERC2763367 - JOZINI TO HLABISA
FROM JOZINI TAXI RANK TURN LEFT INTO P522, TURN RIGHT INTO N2 AND TURN RIGHT INTO NO NAME ROAD GRAVELL ROAD UP TO GOLELA AND RETURN USING THE SAME ROUTE.  12.72 KZPRERC2763465 - JOZINI TO STANGER FROM JOZINI TAXI RANK TURN LEFT INTO P522, TURN RIGHT INTO N2 STRAIGHT THEN TURN LEFT INTO NO NAME ROAD AND TURN LEFT INTO		
RETURN USING THE SAME ROUTE.  12.72 KZPRERC2763465 - JOZINI TO STANGER  FROM JOZINI TAXI RANK TURN LEFT INTO P522, TURN RIGHT INTO N2 STRAIGHT THEN TURN LEFT INTO NO NAME ROAD AND TURN LEFT INTO	12.71	KZPRERC2763416 - JOZINI TO GOLELA
FROM JOZINI TAXI RANK TURN LEFT INTO P522, TURN RIGHT INTO N2 STRAIGHT THEN TURN LEFT INTO NO NAME ROAD AND TURN LEFT INTO		
	12.72	KZPRERC2763465 - JOZINI TO STANGER



# GAZETTE LGKZNG07-2021-MAY REGION: ALL

12.73	KZPRERC2763514 - JOZINI TO MABIBI
12.75	
	FROM JOZINI TAXI RANK TURN RIGHT INTO P532, TURN RIGHT INTO P449 AND TURN LEFT INTO D9, TURN RIGHT INTO 1850 UP TO MABIBI AND RETURN USING THE SAME ROUTE.
12.74	KZPRERC2763563 - JOZINI TO EBUHLENI
	FROM JOZINI TAXI RANK TURN LEFT INTO P522 TURN LEFT INTO N2 THEN TURN LEFT INTO R618, TURN LEFT INTO D180, TURN RIGHT INTO D240, TURN RIGHT D1812 PICK AND DROP UP TO EBUHLENI AND RETURN USING THE SAME ROUTE.
12.75	KZPRERC2763612 - JOZINI TO MASHAVANE
	FROM JOZINI TAXI RANK TURN RIGHT INTO P522 GO STRAIGHT UP TO T-JUNCTION THEN TURN LEFT INTO P443, TURN RIGHT INTO P1842 UP TO MASHAVANA PICK AND DROP AND RETURN WITH PASSENGERS USING THE SAME ROUTE.
12.76	KZPRERC2763661 - JOZINI TO MANGQUNGUBEZANA
	FROM JOZINI TAXI RANK TURN LEFT INTO P522, TURN LEFT INTO N2 THEN TURN LEFT INTO KING FISH, TURN RIGHT INTO P2/8 AND THEN TURN LEFT INTO D1887 UP TO MANGQUNGUBEZANA PICK AND DROP AND RETURN USING THE SAME ROUTE WITH PASSENGERS.
12.77	KZPRERC2763710 - JOZINI TO BIVA KLEBE
	FROM JOZINI TAXI RANK TURN RIGHT INTO P522, TURN RIGHT INTO P449 THEN TURN LEFT INTO D9, TURN RIGHT INTO D21 AND GO STRAIGHT UP TO BIZA PICK AND DROP AND RETURN USING THE SAME ROUTE.
12.78	KZPRERC2763759 - JOZINI TO MANABA
	FROM JOZINI TAXI RANK TURN RIGHT INTO P522 TURN RIGHT INTO P449 THEN TURN LEFT INTO D9, TURN RIGHT INTO D1850 TURN RIGHT INTO D1882 UP TO MANABA PICK AND DROP AND RETURN USING THE SAME ROUTE AND RETURN WITH PASSENGERS.
12.79	KZPRERC2763808 - JOZINI TO MKHONJENI
	FROM JOZINI TAXI RANK TURN RIGHT INTO P522, TURN RIGHT INTO P449 THEN TURN LEFT INTO D9 STRAIGHT UP TO MKHONJANENI PICK AND DROP AND RETURN BACK WITH PASSENGERS.
12.80	KZPRERC2763857 - JOZINI TO GERMISTON
	FROM JOZINI TAXI RANK TURN LEFT INTO P522 TURN RIGHT INTO N2 PASS PONGOLA, PIET RETIEF, ERMELO JOIN N17 TURN RIGHT INTO R29 PASS BETHAL TRICHARD, KINROSS, LEANDRA JOIN R51 PAUL KRUGER HOUFWEG, TURN LEFT INTO R21 VOORTREKKER PASS BENONI TURN LEFT INTO R21 UP TO GERMISTONE TAXI RANK AND RETURN USING THE SAME ROUTE WITH PASSENGERS.
12.81	KZPRERC2763906 - JOZINI TO NQUTSHINI
	FROM JOZINI TAXI RANK TURN LEFT INTO P522, TURN RIGHT INTO N2 TURN LEFT INTO ZULUNYANA THEN LEFT INTO R22, TURN RIGHT INTO D675 UP TO NQUTSHINI PICK AND DROP AND RETURN USING THE SAME ROUTE.
12.82	KZPRERC2763955 - JOZINI TO VRYHEID
	FROM JOZINI TAXI RANK TURN LEFT INTO P522, TURN RIGHT INTO N2, TURN LEFT INTO R69, TURN LEFT INTO R66 THEN TURN RIGHT AT TOTAL GARAGE UP TO VRYHEID TAXI RANK DROP OFF AND RETURN BACK WITH PASSENGERS USING THE SAME ROUTE.
12.83	KZPRERC2764004 - JOZINI TO DURBAN
	FROM JOZINI TAXI RANK TURN LEFT INTO P522, TURN LEFT INTO N2 PASS MKHUZE, HLUHLUWE, MTUBATUBA, RICHARDS BAY TURN RIGHT TO EMPANGENI, MTHUNZINI, GINGINDLOVU, STANGER, UMHLALI, SHAKASKRAAL, TONGAAT, VERULAM, MOUNT EDGECOMBE, AVOCA TO DURBAN AND RETURN WITH PASSENGERS USING THE SAME ROUTE.
12.84	KZPRERC2764053 - JOZINI TO KLERKDORP
	FROM JOZINI TAXI RANK TURN LEFT INTO P522, TURN RIGHT INTO N2 STRAIGHT TO PONGOLA, PIET RETIEF, ERMELO TURN RIGHT TO R23, TURN LEFT TO R21, TURN RIGHT TO R11, TURN LEFT TO MURRAY STREET, R29 TO BETHAL TURN LEFT TO R29 TRIOCHARD, KINROSE ALEXANDRA TURN LEFT TO R50, TURN RIGHT TO N17, TURN LEFT N3 TURN LEFT TO N12, TURN LEFT TO UNDERSON DROP OFF AND RETURN WITH PASSENGERS USING THE SAME ROUTE.
12.85	KZPRERC2764102 - JOZINI TO WELKOM
	FROM JOZINI TAXI RANK TURN LEFT INTO P522 TURN RIGHT INTO N2 STRAIGHT INTO PONGOLA, PIET RETIEF TURN RIGHT TO R23, TURN LEFT R21 THEN TURN RIGHT R11, TURN LEFT TO MURRAY STREET R29 TO BETHAL, TRICHARD, KINROSS, ALENDRA, DEVON, SPRING N17 TURN LEFT TO N3 THEN TURN LEFT TO N12 CALTONVILLE, POTCHEFSTROOM TO WELKOM TAXI RANK DROP OFF AND RETURN WITH PASSENGERS USING THE SAME ROUTE.
12.86	KZPRERC2764151 - JOZINI TO NDONSA
	FROM JOZINI TAXI RANK TURN RIGHT INTO P522 TURN RIGHT TO P449 PICK AND DROP AND RETURN USING THE SAME ROUTE PICK AND DROP.
12.87	KZPRERC2764200 - JOZINI TO MABUYAKHULU
	FROM JOZINI TAXI RANK TURN RIGHT INTO P522 TURN LEFT TO P443 TO MABUYAKHULU PICK AND DROP AND RETURN ON THE SAME ROUTE.
12.88	KZPRERC2764249 - JOZINI TO EKUKHANYENI
	FROM JOZINI TAXI RANK TURN RIGHT INTO P522, TURN LEFT INTO P443 STRAIGHT UP TO BHAMBANANA TURN RIGHT TO D1842 PICK AND DROP AND RETURN ON THE SAME ROUTE.
12.89	KZPRERC2764298 - JOZINI TO EMANYISENI
	FROM JOZINI TAXI RANK TURN RIGHT INTO P522 TURN LEFT INTO P443 TO D1841 MANYISENI CLINIC AND RETURN WITH THE SAME ROUTE PICK AND DROP.
12.90	KZPRERC2764347 - JOZINI TO BHAMBANANI
	FROM JOZINI TAXI RANK TURN RIGHT INTO P522 STRAIGHT TURN LEFT INTO P443 BHAMBANANI THEN RIGHT INTO D2375 UP TO BHAMBANANI PICK AND DROP AND RETURN WITH PASSENGERS USING THE SAME ROUTE.
12.91	KZPRERC2764396 - JOZINI TO JOZINI MALL
	FROM JOZINI TAXI RANK TURN RIGHT INTO P522 THEN TURN RIGHT ON THE T-JUNCTION STRAIGHT UP TO JOZINI MALL TAXI RANK PICK AND DROP AND RETURN USING THE SAME ROUTE.



GAZETTE LGKZNG07-2021-MAY

**REGION: ALL** 

12.92 KZPRERC2764445 - JOZINI TO MBOZA

FROM JOZINI TAXI RANK TURN RIGHT INTO P522 TURN RIGHT INTO JOZINI MALL ROAD PASS MALL, TURN LEFT INTO P1834 STRAIGHT PASS MJINDI FARM GO STRAIGHT UP TO MBOZA PICK AND DROP AND RETURN USING THE SAME ROUTE.

12.93 KZPRERC2764494 - JOZINI TO MSIYANE

FROM JOZINI TAXI RANK TURN RIGHT INTO P522 STRAIGHT THEN TURN LEFT INTO D850 UP TO MSIYANE PICK AND DROP AND RETURN WITH PASSENGERS USING THE SAME ROUTE.



LGKZNG07-2021-MAY REGION: ALL

	Anniination Number: ADD0400000		Constitution   OKZNOCZ COOL MAN
1)	Application Number: APP0128232	2)	Gazette Number: LGKZNG07-2021-MAY
3)	<b>Applicant:</b> PP NDLOVU <b>ID NO.</b> 7401025457089	4)	Applicant Address: 21 PETRIA AVENUE
	Association: MOLWENI WYEBANK TAXI ASSOCIATION		WYBANK
			KLOOF
			3610
5)	Existing Licence Holder: NOT APPLICABLE	6)	Existing Licence Holder Address:
	ID NO. NOT APPLICABLE		NOT APPLICABLE
7)	Type of application: NEW OPERATING LICENCE	8)	Operating Licence Number: NOTAVAILABLE
9)	Vehicle Type: MINIBUS	10)	1 X 15 (SEATED) + 0 (STANDING)
11)	Region: DURBAN WEST		
12.1	2206NE2206RK00047577 - HILLCREST TO PINETOWN.		
	FROM HILLCREST TAXI RANK LEFT INANDA ROAD, LEFT OLD MAIN ROAD, T RIGHT TO ANDERSON ROAD AND INTO ANDERSON ROAD TAXI RANK AND F		
12.2	2206O52206LS00047579 - MOLWENI TO DURBAN.		
	FROM MOLWENI TAXI RANK TURN RIGHT TO INANDA ROAD, LEFT OLD MAIN VALLEY AND PROCEED INTO DURBAN, TURN LEFT INTO BEREA ROAD NOF INTO UNIVERSITY AVENUE, RIGHT TO LANCERS ROAD, RIGHT INTO WILLS F	RTH, INTO	O OLD DUTCH ROAD, TURN RIGHT INTO MARKET ROAD, RIGHT
	RETURN.	.5/10 [	THE MEDICALES MAINTAINS.
	FROM WILLS ROAD TAXI RANK, RIGHT INTO WARWICK AVENUE / MARKET PROCEED DIRECTLY TO THE WESTERN FREEWAY (N3) AND RETURN TO MODIRECTION.		
12.3	2206O52206NE00047574 - CHARTER SERVICE.		
	FROM MOLWENI TAXI RANK TO POINT WITHIN THE PROVINCE OF KZN ONLY	Y.NO PIC	KING UP OR SETTING OF PASSENGERS AT EN ROUTE.
12.4	2206O52206OY00047572 - MOLWENI TO HILLCREST.	, -	
	FROM MOLWENI TAXI RANK TURN RIGHT TO INANDA ROAD AND TURN LEFT AND THEN TURN BACK AT ASHLEY DRIVE TO HILLCREST TAXI RANK AND R		
12.5	2206O52206OY00047578 - MOLWENI TO KLOOF.		
	FROM MOLWENI TAXI RANK TURN RIGHT TO INANDA ROAD AND TURN LEFT KRANSKLOOF NATURE RESERVE PROCEED ON KLOOF FALLS ROAD INTO ( SHOPPING CENTRE AND RETURN.	T TO LIN CHURCH	K ROAD AND TURN RIGHT INTO BRIDLE ROAD AND PROCEED PAST ROAD TURN RIGHT INTO OLD MAIN ROAD INTO VILLAGE
12.6	2206O52206PE00047575 - MOLWENI TO WATERFALL.		
	FROM MOLWENI TAXI RANK, TURN RIGHT TO INANDA ROAD AND TURN LEF RIGHT INTO INANDA ROAD AND DRIVE INTO WATERFALL TAXI RANK AND TI		
12.7	2206OZ21004R00049197 - WYEBANK TO DURBAN.		
	FROM MOLWENI TAXI RANK PROCEED BY WYBANK ROAD, TURN LEFT INTO GLAMIS ROAD, CROSS TO SANDER ROAD, TURN LEFT INTO CONVENTRY AVENUE, TURN RIGHT INTO SHEPSTONE ROAD, TURN LEFT INTO OLD MAIN ROAD, TURN RIGHT INTO STAPLETON ROAD, LEFT INTO M13 JOIN N3 TOWARDS DURBAN, LEFT INTO BEREA ROAD NORTH, PROCEED TO JOIN OLD DUTCH ROAD, RIGHT INTO MARKET ROAD, RIGHT INTO UNIVERSITY AVENUE, RIGHT INTO LANCERS LANE, RIGHT INTO WILLS ROAD AND RANK AT WILLS ROAD TAXI RANK.  RETURN ALONG WARWICK AVENUE/MARKET ROAD, LEFT INTO WEST STREET, LEFT INTO RUSSEL STREET AND PROCEED DIRECTLY INTO WESTERN FREEWAY (N3) AND RETURN TO MOLWEN! TAXI RANKALONG THE SAME ROUTE IN THE OPPOSITE DIRECTION.		
12.8	2206OZ2206PA00047581 - WYEBANK TO NEW GERMANY - PINETOWN AND R		
	FROM WYEBANK TAXI RANK TURN LEFT TO HILLTOP ROAD, AND TURN LEFT INTO CRESCENT THEN TURN RIGHT INTO HILLTOP ROAD, TURN RIGHT INTO WYEBANK ROAD, AND TURN LEFT INTO GLAMIS ROAD, THEN CROSS INTO SANDER ROAD AND TURN LEFT INTO CONVENTRY AVENUE AND LEFT INTO SECOM ROAD, LEFT INTO BLASE ROAD AND TURN RIGHT INTO CHELSEA AVENUE AND LEFT INTO ESCOM ROAD, LEFT VALLEY VIEW ROAD, RIGHT INTO LENNER ROAD, LEFT INTO ALCON ROAD, RIGHT INTO OTTO VOLDEK ROAD, THEN PROCEED ON STAPLETON ROAD, RIGHT INTO OLD MAIN ROAD, RIGHT INTO ESCOM ROAD, LEFT INTO SUFFERT STREET, RIGHT INTO MASON STREET, RIGHT INTO OPPENHEIMER STREET, LEFT INTO DEVON ROAD RIGHT INTO OPPENHEIMER STREET, LEFT INTO DEVON ROAD RIGHT INTO OPPENHEIMER STREET, RIGHT INTO BEVISS ROAD, LEFT INTO CHERRY ROAD, LEFT INTO HENWOOD ROAD AND TURN AROUND ON HENWOOD ROAD TO REJON CHERRY ROAD, LEFT INTO CHERRY ROAD, LEFT INTO CROMPTON STREET, RIGHT INTO HALIFAX ROAD TO REJON CROMPTON STREET ALONG CROMPTON STREET, RIGHT INTO SCOTT ROAD, LEFT INTO MANORS ROAD, LEFT INTO GLENUGIE ROAD, THEN PROCEED ON MOODIE STREET, RIGHT INTO HILL STREET THEN JOIN ANDERSON ROAD AND RANK AT ANDERSON ROAD TAXI RANK AND RETURN TO WYBANK ALONG THE SAME ROUTE.		
12.9	2206OZ2206R400049196 - WYEBANK AND WESTMEAD.		
	FROM WYEBANK TAXI RANK TURN RIGHT INTO FANNIN ROAD, PROCEED TO RIGHT INTO WYEBANK ROAD, PROCEED TO PIONEER ROAD, TURN LEFT IN ROAD, HILLCLIMB ROAD INTO GOODWOOD ROAD, PROCEED TO P.M.C. GROAD, TURN LEFT INTO SUKUZA ROAD, TURN RIGHT INTO KYLAMI ROAD, TURN RIGHT INTO ALBERT ROAD, TURN LEFT INTO WESTMEAD ROAD AND TURN RIGHT INTO ANDERSON ROAD INTO ANDERSON ROAD TAXI RANK AN	TO M13 OUP ANI URN LE TURN LI	AND RIGHT INTO RICHMOND ROAD, TURN RIGHT TO TRAFFORD ) NETURN BY THE SAME ROUTE AND TURN RIGHT INTO HILLCLIMB TINTO CIRCUIT ROAD AND TURN LEFT INTO MALCOLM ROAD, FT INTO RICHMOND ROAD, CROSS INTO OLD MAIN ROAD AND



LGKZNG07-2021-MAY REGION: ALL

12.10 | 2206OZ2206RK00047582 - WYEBANK TO PINETOWN.

8.1 FROM WYEBANK TAXI RANK TURN LEFT TO CIRCLE DRIVE, PROCEED AND TURN RIGHT TO ORCHID AVENUE AND TURN LEFT INTO DAISY LANE AND TURN RIGHT INTO ALMOND AVENUE AND RIGHT INTO ALOE AVENUE AND LEFT INTO CHERRY ROAD, AND TURN RIGHT INTO CIRCLE DRIVE AND RIGHT INTO WYEBANK ROAD AND TURN RIGHT INTO THUTHUKA DRIVE AND LEFT INTO WYEBANK ROAD, RIGHT INTO UMUNGA ROAD, LEFT UMUNGA ROAD RIGHT MDONI CRESCENT, LEFT UMUNGA ROAD, RIGHT WYBANK ROAD THEN TURN LEFT INTO GLAMIS ROAD AND TURN RIGHT INTO GORDON PIRRIE CRESCENT AND RIGHT INTO GLAMIS ROAD THEN TURN RIGHT INTO BOSSE STREET AND RIGHT INTO BOHMER ROAD CROSS INTO HIGH STREET, TURN RIGHT INTO CAMPBELL ROAD WHICH BECOMES GLENUGIE ROAD AND TURN RIGHT INTO KINGS ROAD AND LEFT INTO ANDERSON ROAD INTO ANDERSON ROAD TAXI RANK AND RETURN BY THE SAME ROUTE TO WYBANK TAXI RANK.

8.2 FROM WYBANK TAXI RANK TURN LEFT INTO UMUNGA ROAD, THEN TURN RIGHT INTO UMDONI CRESCENT AND TURN LEFT INTO UMUNGA ROAD AND LEFT INTO WYBANK ROAD, THEN LEFT INTO GLAMIS ROAD, TURN RIGHT INTO BOSSE STREET, RIGHT INTO BOHMER ROAD THEN CROSS INTO HIGH SREET AND RIGHT INTO MONORS ROAD AND RIGHT INTO DOONE ROAD, LEFT INTO BEARE DRIVE, CROSS TO JOIN FAIRVIEW CRESCENT AND RIGHT INTO FERNLEIGH ROAD LEFT INTO TYRONE SPY, RIGHT INTO PADFIELD ROAD AND LEFT INTO MANORS ROAD, TURN RIGHT INTO GLENUE ROAD AND TURN RIGHT INTO KINGS ROAD AND LEFT INTO ANDERSON ROAD TAXI RANK AND RETURN BY THE SAME ROUTE TO WYBANK TAXI RANK.

8.3 FROM WYBANK TAXI RANK TURN RIGHT INTO DAHLIA DRIVE, RIGHT INTO ZAMOKUHLE ROAD AND TURN RIGHT INTO ROCK AND TURN RIGHT INTO WYBANK ROAD, RIGHT INTO MARIEVALE DRIVE AND TURN RIGHT INTO KRANTZVIEW ROAD AND TURN LEFT INTO EDWIN SWALES ROAD AND PROCEED INTO KLOOFLANDS ROAD AND LEFT INTO BUCKINGHAM ROAD AND LEFT INTO EMOLWENI ROAD AND RIGHT INTO DAN PIENAAR ROAD, LEFT INTO DOUGLAS ROAD AND TURN LEFT INTO KLOOF FALLS ROAD AND RIGHT INTO IMPANGELE ROAD, TURN LEFT INTO ABELIA ROAD AND RIGHT INTO CHURCH ROAD, PROCEED TO WILLINGDON AVENUE TURN RIGHT INTO PIONEER ROAD, PROCEED INTO OLD MAIN ROAD, AND TURN LEFT INTO WILLAGE ROAD LEFT INTO M13 AND TURN LEFT INTO OLD MAIN ROAD AND RIGHT INTO ANDERSON ROAD INTO ANDERSON TAXI RANK AND RETURN BY THE SAME ROUTE TO WYBANK TAXI RANK.

12.11 2206RK2206R400047571 - MOLWENI TO WESTMEAD.

FROM MOLWENI TAXI RANK TURN RIGHT TO INANDA RD. TURN LEFT OLD MAIN ROAD AND TURN LEFT TO M13 TURN RIGHT TO RICHMOND ROAD LEFT TO TRAFFORD ROAD LEFT TO ALEXANDER ROAD, LEFT ALEXANDER ROAD AND RETURN BY THE SAME ROUTE.

12.12 2206RK2206RK00047568 - MOLWENI TO PINETOWN

FROM MOLWENI TAXI RANK TURN RIGHT TO INANDA ROAD AND PROCEED PASS WATERFALL TO HILLCREST THEN TURN LEFT TO OLD MAIN ROAD AND LEFT TO M13 PROCEED AND TURN LEFT INTO OLD MAIN ROAD AND TURN RIGHT TO ANDERSON RD. INTO ANDERSON RD. TAXI RANK AND RETURN TO MOLWENI.

12.13 2206RK2206RK00047569 - MOLWENI TO NEW GERMANY

FROM MOLWENI TAXI RANK TURN RIGHT TO INANDA ROAD PROCEED TURN LEFT OLD MAIN RD. AND TURN LEFT TO M13 AND TURN LEFT TO OLD MAIN ROAD IN PINETOWN AND TURN LEFT TO GLENUGIE RD. AND THEN TURN RIGHT TO LAUTH ROAD AND TURN LEFT TO CROMPTON STREET AND THEN LEFT TO SHEPSTONE RD. TO NEW GERMANY AND TURN AROUND AND RETURN BY THE SAME ROUTE.



# GAZETTE LGKZNG07-2021-MAY REGION: ALL

1)	Application Number: APP0129332	2)	Gazette Number: LGKZNG07-2021-MAY
3)	Applicant: VM MHLONGO ID NO. 7206145817082 Association: MELMOTH TRANSPORT OWNERS ASSOCIATION	4)	Applicant Address: P O BOX 585 MELMOTH
5)	Existing Licence Holder: NOT APPLICABLE ID NO. NOT APPLICABLE	6)	3835 Existing Licence Holder Address: NOT APPLICABLE
7)	Type of application: NEW OPERATING LICENCE	8)	Operating Licence Number: LKNKZN0116698
9)	Vehicle Type: MINIBUS	10)	1 X 14 (SEATED) + 0 (STANDING)
11)	Region: UTHUNGULU		
12.1	2206Y421004R10049024 - MELMOTH TO BABANANGO FROM MELMOTH TAXI RANK TO VICTORIA STREET, TURN RIGHT TO R66 LE ROUTE.	EFT INTO	R68 TO BABANANGO TAXI RANK, RETURN ALONG THE SAME
12.2	2100DG2100DG00049025 - MELMOTH TO EMPANGENI FROM MELMOTH TAXI RANK TURN RIGHT TO VICTORIA STREET TURN LEFT INTO R34 INTO MAIN ROAD, TURN LEFT IN BIYELA STREET DROP OFF AND TURN BACK ALONG BIYELA STREET, THEN TURN RIGHT TO R34 THEN LEFT ALONG KNUTLEN STREET TO EMPANGENI A RANK AND RETURN TO MELMOTH TAXI RANK, RETURN ON THE SAME ROUTE.		
12.3	2100DG21005H10049026 - MELMOTH TO ESHOWE FROM MELMOTH TAXI RANK TURN RIGHT TO VICTORIA STREET, TURN LEF RANK RETURN ON THE SAME ROUTE.	T TO R6	S AND PROCEED RIGHT TO OSBORNE ROAD TO ESHOWE TAXI
12.4	2100DG2100LA10049027 - MELMOTH TO ULUNDI /MAHLABATHINI: FROM MELMOTH TAXI RANK TURN TO VICTORIA STREET, AND TURN RIGHT TO R66 TURN RIGHT TO MNYAMANA ROAD, TURN RIGHT TO UMFOLOZI, TURN LEFT UDLOKO ROAD FOR DROP OFF AND BACK R66 AND PROCEED AND TURN RIGHT TO PRINCE MAGOGO STREET, TO ULUNDI PLAZA TAXI RANK AND RETURN TO MELMOTH TAXI RANK RETURN ON THE SAME ROUTE.		
12.5	2100DG21005H10049028 - MELMOTH TO DENNY DALTON.		
	FROM MELMOTH TAXI RANK TO VICTORIA STREET, AND TURN RIGHT TO R66 PROCEED TO R34 TURN RIGHT TO P514 DENNY DALTON RANK PICK AND DROP AND RETURN TO MELMOTH RANK, RETURN ON THE SAME ROUTE		
12.6	2100DG2100NE10049029 - MELMOTH TO NQUTHU FROM MELMOTH TAXI RANK AND RIGHT TO VICTORIA STREET PROCEED AND TURN LEFT TO R68 AND PROCEED TO NQUTHU TAXI RANK PICK AND DROP AND REURN TO MELMOTH TAXI RANK, RETURN ON THE SAME ROUTE.		
12.7	2100DG21004R10049030 - MELMOTH TO DURBAN FROM MELMOTH TAXI RANK AND TURN RIGHT TO VICTORIA STREET AND TURN LEFT TO R66, N2, TURN LEFT TO M41, PROCEED TO M4 AND TURN TO ARGYLE ROAD AND LEFT TO UMNGENI ROAD TO LEOPOLD STREET AND TURN RIGHT TO WARWICK AVENUE AND TURN RIGHT TO ALICE STREET AND TO ALBERT STREET, AND RIGHT TO UMNGENI ROAD INTO CRABBE STREET LEFT INTO OSBORNE STREET TAXI RANK DURBAN RETURN ALONG THE SAME ROUTE. RESTRICTION ROUTE NO 7 "NO PICKING UP OF PASSENGERS ON LEOPOLD STREET, WARWICK AVENUE AND ALICE STREET		
	FROM MELMOTH TAXI RANK TURN RIGHT TO VICTORIA STREET AND TURN TO M74 AND TURN LEFT TO KING SHAKA AND TURN LEFT TO GLEDHOW M TURN RIGHT TO R74 AND PROCEED AND TURN LEFT TO N2 PROCEED AND UMNGENI AND TURN RIGHT TO LEOPOLD STREET TO BEREA AND RETURN	ILLING R	DAD FOR DROP OFF.CONTINUE AND TUREN LEFT TO R102AND FF TO M4 TO AGYRLE ROAD AND PROCEED AND TURN LEFT TO
	FROM MELMOTH TAXI RANK TURN RIGHT TO VICTORIA STREET AND TURN RIGHT TO M74 AND TURN RIGHT M25 TO MALANDELA ROAD TURN LEFT TO AROUND BACK TO MALANDELA ROAD AND PROCEED RO R102 TO UMNGE	) JABULA	ROAD TO KWAMASHU MENS HOSTEL DROP AND TURN AND TURN
12.8	2100DG2209QU10049032 - MELMOTH TO MANDENI FROM MELMOTH TAXI RANK TURN RIGHT TO VICTORIA STREET AND TURN P265 AND PROCEED TO ROAD NO 459 TO MANDENI TAXI RANK AND RETUR		
12.9	2206Y422076I10054630 - MELMOTH TO NONGOMA FROM MELMOTH TAXI RANK TURN RIGHT TO VICTORIA STREET TURN RIGHT AGAIN TO R66/R34 PROCEED AND PROCEED TO ULUNDI 19 TURN TO R66 TO NONGOMA TAXI RANK DIRECT AND RETURN.		



LGKZNG07-2021-MAY REGION: ALL

1)	Application Number: APP0129347	2)	Gazette Number: LGKZNG07-2021-MAY
3)	Applicant: HB ZULU ID NO. 6803295576087 Association: MAHLABATHINI-ULUNDI TRANS. ASSOCIATION	4)	Applicant Address: PO BOX 211 MAHLABATHINI KWA ZULU NATAL
5)	Existing Licence Holder: NOT APPLICABLE ID NO. NOT APPLICABLE	6)	3865 Existing Licence Holder Address: NOT APPLICABLE
7)	Type of application: NEW OPERATING LICENCE	8)	Operating Licence Number: LKNKZN0129712
9)	Vehicle Type: MINIBUS	10)	1 X 14 (SEATED) + 0 (STANDING)
11)	Region: ZULULAND		
12.1	2206YH2207XJ10051905 - ULUNDI TO EMPANGENI		
	FROM ULUNDI PLAZA TAXI RANK JOIN PRINCESS MAGOGO ROAD AND PRO BIYELA STREET TO OK TAXI RANK, OFFLOADING AND LOADING , REJOIN R3 PLAZA TAXI RANK USING THE SAME ROUTE.		
12.2	2206YH2206Y410051906 - ULUNDI TO MELMOTH		
	FROM ULUNDI PLAZA TAXI RANK JOIN PRINCESS MAGOGO ROAD AND PRO MELMOTH, TURN LEFT INTO VICTORIA STREET INTO MELMOTH TAXI RANK.	CEED TO RETUR	O KIND DINIZULU HIGHWAY (R66) AND JOIN R34, TURN LEFT TO N TO ULUNDI PLAZA TAXI RANK USING THE SAME ROUTE.
12.3	2206YH2207J510051907 - ULUNDI TO VRYHEID		
	FROM ULUNDI PLAZA TAXI RANK JOIN PRINCESS MAGOGO ROAD AND PRO PROCEED ALONG THE ROAD INTO VRYHEID AND JOIN CHURCH STREET IN STRETCH CRESCENT STREET DIRECT TO THE RAILWAY STATION TAXI RAN	TO VRYH	IEID PLAZA TAXI RANK, OFF-LOÁD AND LOAD. PROCEED TO
12.4	2206YH22076I10051908 - ULUNDI TO NONGOMA		
	FROM ULUNDI PLAZA TAXI RANK JOIN PRINCESS MAGOGO ROAD AND PRO TO NONGOMA, OFF-LOAD AND LOAD. RETURN TO ULUNDI PLAZA TAXI RAN		
12.5	2206YH21004R10051909 - ULUNDI TO DURBAN		
	FROM ULUNDI PLAZA TAXI RANK JOIN PRINCESS MAGOGO ROAD AND JOIN STRAIGHT INTO N3. PROCEED ALONG N3 UNTIL DURBAN, TURN LEFT INTO TURN RIGHT INTO OSBORNE TAXI RANK (DURBAN STATION) OFF-LOAD AND ARGYLE STREET (M4) NORTH COAST, TURN LEFT INTO UMHLANGA RIDGE BALLITO JUNCTION. RETURN TO ULUNDI PLAZA TAXI RANK USING THE SAM	ALICE S' LOAD, NTO N2	TREET AND OFF-LOAD, TURN RIGHT UMNGENI ROAD (R102) AND PROCEED WITH STAMFORT HILL ROAD AND TURN RIGHT INTO NORTH OR PROCEED WITH M4 NORTH AND JOIN N2 NORTH AT
12.6	2206YH2209QU10051910 - ULUNDI TO MANDINI		
	FROM ULUNDI PLAZA TAXI RANK JOIN PRINCESS MAGOGO ROAD AND JOIN GINGINDLOVU, TURN RIGHT INTO MANDINI ROAD AND PROCEED TO MANDI SAME ROUTE.		
12.7	2206YH11008Z10051912 - ULUNDI TO JOHANNESBURG		
	FROM ULUNDI PLAZA TAXI RANK JOIN PRINCESS MAGOGO ROAD AND JOIN PASSING VOLKRUST AND JOIN N3 NORTH AND TURN LEFT INTO VOSLOORL EAST TURNING INTO RISSIK STREET PROCEED AND TURN RIGHT INTO DEV	JS TAXI /ILLIERS	RANK, OFFLOAD AND REJOIN N3 NORTH. JOIN M1 NORTH INTO M2 STREET AND TURN LEFT INTO WANDERERS STREET, PARK CITY
12.8	2206YH2207EP10051913 - ULUNDI TO NKANDLA		
	FROM ULUNDI PLAZA TAXI RANK JOIN PRINCESS MAGOGO ROAD AND JOIN PROCEED TO NKANDLA TAXI RANK, OFF-LOAD AND LOAD. RETURN TO ULL		
12.9	2206YH2206YH00051915 - ULUNDI TO NQUTHU VIA BABANANGO		
	FROM ULUNDI PLAZA TAXI RANK JOIN PRINCESS MAGOGO ROAD AND JOIN TAXI RANK. PROCEED ALONG R68 TO NQUTHU TAXI RANK, OFF-LOAD AND ROUTE.		
	<del></del>		



# GAZETTE LGKZNG07-2021-MAY

**REGION: ALL** 

1)	Application Number: APP0129348	2)	Gazette Number: LGKZNG07-2021-MAY
3)	Applicant: HB ZULU ID NO. 6803295576087	4)	Applicant Address: PO BOX 211
	Association: MAHLABATHINI-ULUNDI TRANS. ASSOCIATION		MAHLABATHINI KWA ZULU NATAL
			3865
5)	Existing Licence Holder: NOT APPLICABLE ID NO. NOT APPLICABLE	6)	Existing Licence Holder Address: NOT APPLICABLE
7)	Type of application: NEW OPERATING LICENCE	8)	Operating Licence Number: LKNKZN0129711
9)	Vehicle Type: MINIBUS	10)	1 X 14 (SEATED) + 0 (STANDING)
11)	Region: ZULULAND	10)	TX 14 (GEATED) + 0 (GTANDING)
12.1	2206YH2207XJ10051905 - ULUNDI TO EMPANGENI		
	FROM ULUNDI PLAZA TAXI RANK JOIN PRINCESS MAGOGO ROAD AND P	DOCEED T	O KIND DINIZULU HIGHWAY (BEE) AND TOIN B24 AND TURN INTO
	BIYELA STREET TO OK TAXI RANK, OFFLOADING AND LOADING , REJOIN PLAZA TAXI RANK USING THE SAME ROUTE.		
12.2	2206YH2206Y410051906 - ULUNDI TO MELMOTH		
	FROM ULUNDI PLAZA TAXI RANK JOIN PRINCESS MAGOGO ROAD AND P MELMOTH, TURN LEFT INTO VICTORIA STREET INTO MELMOTH TAXI RAI		
12.3	2206YH2207J510051907 - ULUNDI TO VRYHEID		
	FROM ULUNDI PLAZA TAXI RANK JOIN PRINCESS MAGOGO ROAD AND P PROCEED ALONG THE ROAD INTO VRYHEID AND JOIN CHURCH STREET STRETCH CRESCENT STREET DIRECT TO THE RAILWAY STATION TAXI F	INTO VRY	HEID PLAZA TAXI RANK, OFF-LOAD AND LOAD. PROCEED TO
12.4	2206YH22076I10051908 - ULUNDI TO NONGOMA		
	FROM ULUNDI PLAZA TAXI RANK JOIN PRINCESS MAGOGO ROAD AND P TO NONGOMA, OFF-LOAD AND LOAD. RETURN TO ULUNDI PLAZA TAXI R		
12.5	2206YH21004R10051909 - ULUNDI TO DURBAN		
	FROM ULUNDI PLAZA TAXI RANK JOIN PRINCESS MAGOGO ROAD AND JOIN R66, PROCEED LEFT ALONG R66 UNTIL JOINING DOKODWENI RAM PLAZA STRAIGHT INTO N3. PROCEED ALONG N3 UNTIL DURBAN, TURN LEFT INTO ALICE STREET AND OFF-LOAD, TURN RIGHT UMNGENI ROAD (R102) AND TURN RIGHT INTO OSBORNE TAXI RANK (DURBAN STATION) OFF-LOAD AND LOAD, PROCEED WITH STAMFORT HILL ROAD AND TURN RIGHT INTO ARGYLE STREET (M4) NORTH COAST, TURN LEFT INTO UMHLANGA RIDGE IND N2 NORTH OR PROCEED WITH M4 NORTH AND JOIN N2 NORTH AT BALLITO JUNCTION. RETURN TO ULUNDI PLAZA TAXI RANK USING THE SAME ROUTE.		
12.6	2206YH2209QU10051910 - ULUNDI TO MANDINI		
	FROM ULUNDI PLAZA TAXI RANK JOIN PRINCESS MAGOGO ROAD AND JOIN GINGINDLOVU, TURN RIGHT INTO MANDINI ROAD AND PROCEED TO MAI SAME ROUTE.		
12.7	2206YH11008Z10051912 - ULUNDI TO JOHANNESBURG		
	FROM ULUNDI PLAZA TAXI RANK JOIN PRINCESS MAGOGO ROAD AND JOIN R66 SOUTH, PROCEED AND JOIN R34 NORTH, JOIN N11 NORTH TO R23 PASSING VOLKRUST AND JOIN N3 NORTH AND TURN LEFT INTO VOSLOORUS TAXI RANK, OFFLOAD AND REJOIN N3 NORTH. JOIN M1 NORTH INTO M2 EAST TURNINING INTO RISSIK STREET PROCEED AND TURN RIGHT INTO DEVILLIERS STREET AND TURN LEFT INTO WANDERERS STREET, PARK CITY TAXI RANK, OFF-LOAD AND LOAD. RETURN TO ULUNDI PLAZA TAXI RANK USING THE SAME ROUTE.		
12.8	2206YH2207EP10051913 - ULUNDI TO NKANDLA		
	FROM ULUNDI PLAZA TAXI RANK JOIN PRINCESS MAGOGO ROAD AND J PROCEED TO NKANDLA TAXI RANK, OFF-LOAD AND LOAD. RETURN TO		
12.9	2206YH2206YH00051915 - ULUNDI TO NQUTHU VIA BABANANGO		
	FROM ULUNDI PLAZA TAXI RANK JOIN PRINCESS MAGOGO ROAD AND JOTAXI RANK. PROCEED ALONG R68 TO NQUTHU TAXI RANK, OFF-LOAD A ROUTE.		
	•		

3)

5)



# **GAZETTE**

**REGION: ALL** 

LGKZNG07-2021-MAY

1) Application Number: APP0129634

Applicant: EL MSIMANGA ID NO. 6901285351089

Association: NTUZUMA TAXI ASSOCIATION

**Existing Licence Holder:** NOT APPLICABLE **ID NO.** NOT APPLICABLE

Applicant Address: 4)

C 607 NTATHELI RD NTUZUMA KWAZULU NATAL 4032

Existing Licence Holder Address: NOT APPLICABLE 6)

Type of application: NEW OPERATING LICENCE 7)

Vehicle Type: MINIBUS TAXI 9)

8) Operating Licence Number: LKNKZN0143938

Gazette Number: LGKZNG07-2021-MAY

1 X 9-16 (SEATED) + 0 (STANDING) 10)

Region: GREATER NORTH 11)

12.1 2206MY21004R00049295 - NTUZUMA TO DURBAN

FROM ITHENDELE DRIVE TAXI RANK NEAR KWANOZAZA SHOPPING CENTRE ALONG ANY OF ROUTES (S) 1 TO 4 ABOVE INTO NTUZUMA ACESS ROAD RIGHT INTO KWAMASHU HIGHWAY (M25) INTO NORTH COAST ROAD INTO UMGENI ROAD (PROCEED TO SOLDIER'S WAY AND TO SOLDIER'S WAY TAXI RANK OR RIGHT INTO LEOPOLD STREET RIGHT INTO WARWICK AVENUE INTO CENTENARY ROAD AND PROCEED TO CENTENARY ROAD TAXI RANK.

2)

FROM ITHENDELE DRIVE TAXI RANK NEAR KWANOZAZA SHOPPING CENTRE ALONG ANY OF THE INNER CIRCLE ROUTES WITHIN NTUZUMA AS PER ROUTES 1 TO 4 ABOVE INTO KWAMASHU HIGHWAY(M25) RIGHT INTO THE N2 LEFT INTO INANDA ROAD (M21) INTO SEA COW LAKE ROAD RIGHT INTO NORTH COAST ROAD AND PROCEED TO THE END POINTS AS IN 1.1 ABOVE.

FROM THE STATING POINT IN 1.1 ABOVE INTO KWAMASHU HIGHWAY (M25 RIGHT INTO THE N2 LEFT INTO INANDA ROAD (M21) OFF RAMP LEFT INTO UMGENI ROAD (M19) ALONG UMGENI ROAD AND PROCEED TO THE END POINTS AS IN 1.1

FROM THE STARTING POINT IN 1.1 ABOVE INTO KWAMASHU HIGHWAY RIGHT INTO THE N2 ALONG THE N2 LEFT INTO THE N3 ALONG THE N3 INTO OLD DUTCH ROAD (LEFT INTO CENTENARY ROAD AND PROCEED TO CENTENARY ROAD TAXI RANK OR INTO ALICE STREET RIGHT INTO SOLDIER'S WAY AND PROCEED TO SOLDIER'S WAY TAXI RANK.

FROM THE STARTING POINT IN 1.1 ABOVE INTO KWAMASHU HIGHWAY (M25) INTO NORTH COAST ROAD INTO UMGENI ROAD LEFT INTO ARGYLE ROAD RIGHT INTO BRICKHILL ROAD INTO POINT ROAD RIGHT INTO BAY TERRACE RIGHT INTO STANGER STREET LEFT INTO ORDNANCE ROAD LEFT INTO SOLDIER'S WAY RIGHT INTO QUEEN STREET RIGHT INTO FIELD STREET AND PROCEED TO SOLDIER'S WAY TAXI RANK OR INTO LEOPOLD STREET RIGHT INTO WARWICK AVENUE INTO CENTENARY ROAD AND PROCEED TO CENTENARY ROAD TAXI RANK.

12.2 2206MY2206RK00049296 - NTUZUMA TO PINETOWN

> FROM THE STARTING POINT ON ITHENDELE DRIVE NEAR KWANOZAZA SHOPPING CENTRE ALONG ANY OF THE INNER CIRCLE ROUTES 1 TO 4 WITHIN NTUZUMA TOWNSHIP ALONG ITHENDELE DRIVE LEFT INTO NTUZUMA ACCEDD ROAD RIGHT INTO KWAMASHU HIGHWAY (M25) TURN RIGHT INTO THE N2 ALONG THE N2 LEFT INTO INANDA ROAD (M21) OFF RAMP RIGHT INTO UMGENI ROAD (M19) INTO ST JOHNS AVENUE RIGHT INTO OLD MAIN ROAD LEFT INTO MOODIE STREET RIGHT INTO HILL STREET AND PROCEED TO THE END POINT ON HILL STREET.

> FROM THE STARTING POINT ABOVE ALONG THE ROUTES INDICATED ABOVE RIGHT INTO THE N2 ALONG THE N2 INTO THE N3 INTO THE M13 RIGHT INTO OLD MAIN ROAD RIGHT INTO MOODIE STREET RIGHT INTO HILL STREET AND PROCEED TO THE END POINT ON HILL STREET.

AND
FROM THE STARTING POINT ABOVE ALONG THE ROUTES INDICATED ABOVE RIGHT INTO UMGENI ROAD (M19) ALONG THE M19 RIGHT INTO OTTO
VOLEK ROAD LEFT INTO SHEPSTONE ROAD LEFT INTO REGENT STREET RIGHT INTO CHELSEA AVENUE LEFT INTO CHELSEA AVENUE LEFT INTO
ESCOM ROAD RIGHT INTO OLD MAIN ROAD RIGHT INTO TRAFFORD ROAD LEFT INTO HILLCLIMB ROAD LEFT INTO KYALAMI ROAD INTO CIRCUIT ROAD
LEFT INTO MALCOLM ROAD LEFT INTO ALBERT ROAD LEFT INTO ALEXANDER ROAD LEFT INTO OLD MAIN ROAD RIGHT INTO MOODIE STREET RIGHT
INTO HILL STREET AND PROCEED TO THE TAXI RANK ON HILL STREET.

12.3 2206MY2206U200049297 - NTUZUMA TO VERULAM

> FROM THE STARTING POINT (ITHENDELE DRIVE TAXI RANK) NEAR KWANOZAZA SHOPPING CENTRE ALONG ANY OF THE INNER CIRCLE ROUTES WITHIN NTUZUMA TOWNSHIP ALONG ITHENDELE DRIVE LEFT INTO NTUZUMA ACCESS ROAD RIGHT INTO KWAMASHU HIGHWAY (M25) ALONG THE M25 LEFT INTO R102 PASS WHITE HOUSE SHOPPING CENTRE ALONG R102 RIGHT INTO WICK STREET LEFT INTO IRELAND STREET AND PROCEED TO AN APPROVED TAXI RANK ON IRELAND STREET.

ALTERNATIVE ROUTE

ALONG THE SAME ROUTE ABOVE INTO NTUZUMA ACCESS ROAD INTO INDUSTRIAL PARK ROAD LEFT INTO PHOENIX HIGHWAY LEFT INTO R102 AND PROCEED TO VERULAM AS PER THE ABOVE ROUTE

RESTRICTION: NO PICKING UP OF PASSENGERS ON PHOENIX HIGHWAY.

12.4 21004R2206MY00049299 - DURBAN TO NTUZUMA

> FROM SOLDIER'S WAY TAXI RANK RIGHT INTO FIELD STREET INTO ALBERT STREET INTO UMGENI ROAD INTO NORTH COAST ROAD INTO KWAMASHU HIGHWAY (M25) LEFT INTO NTUZUMA ACCESS ROAD ALONG NTUZUMA ACCESS ROAD RIGHT INTO ITHENDELE DRIVE AND PROCEED TO NTUZUMA ALONG ANY OF THE INNER CIRLE ROUTES WITHIN NTUZUMA.

FROM CENTENARY ROAD TAXI RANK RIGHT INTO MARKET ROAD LEFT INTO ALICE STREET LEFT INTO ALBERT STREET INTO UMGENI ROAD INTO NORTH COAST ROAD INTO KWAMASHU HIGHWAY (M25) AND PROCEED TO THE END POINT ALONG ROUTES IN 5.1 ABOVE.

FROM SOLDIER'S WAY TAXI RANK RIGHT INTO FIELD STREET LEFT INTO LEOPOLD STREET INTO CANONGATE ROAD OR FROM CENTENARY ROAD TAXI RANK RIGHT INTO MARKET ROAD RIGHT INTO LEOPOLD STREET INTO CANONGATE ROAD INTO THE WESTERN FREEWAY (N3) INTO THE N2 LEFT INTO KWAMASHU HIGHWAY (M25) AND PROCEED TO THE END POINT ALONG ROUTES IN 5.1 ABOVE.



LGKZNG07-2021-MAY REGION: ALL

1)	Application Number: APP0129674	2)	Gazette Number: LGKZNG07-2021-MAY
3)	Applicant: ZJ MZAMA ID NO. 7212190303085 Association: FREDVILLE TAXI OWNERS ASSOCIATION	4)	Applicant Address: 1915 FIKELA ROAD INCHANGA WARD 4 3670
5)	Existing Licence Holder: ME NZAMA ID NO. 7210135502084	6)	Existing Licence Holder Address: P O BOX 63 INCHANGA 3670
7)	Type of application: DECEASED TRANSFER	8)	Operating Licence Number: LGKZN1503001952
9)	Vehicle Type: MINIBUS	10)	1 X 15 (SEATED) + 0 (STANDING)
11)	Region: DURBAN WEST		
12.1	22068T22068T00049313 - FREDVILLE INCHANGA TO CATO RIDGE ABATTOIR FROM FREDVILLE TAXI RANK TURN RIGHT INTO P1-3/ R103 TURN RIGHT INTAT THE ABATTOIR, RETURN ALONG THE SAME ROUTE TO FREDVILLE IN REVERSE.		/ EDDIE HAGAN DRIVE TOWARD CATO RIDGE ABATTOIR AND RANK
12.2	22068T22068T00049314 - FREDVILLE INCHANGA TO PIETERMARITZBURG		
	FROM FREDVILLE TAXI RANK, TURN RIGHT INTO P1-3 / R103 PASS RADNOF INTO N3, RIGHT INTO P418, RIGHT INTO P1-3, TURN AROUND AT CAMPERDO ROAD TOWARDS PIETERMARITZBURG. FROM THE N3 TURN LEFT INTO OLL INTO PIETERMARITZ STREET, RIGHT INTO PINE STREET, RIGHT INTO BERGETIEF STREET AND RETURN INTO AND ALONG BERG STREET, RIGHT INTO INTO AND ALONG BERG STREET, RIGHT INTO INTO AND ALONG THE N3 TOWARDS CAMPERDOWN AND FOLLOW THE FOR	OWN MA O GREYT G STREE O EAST	IGISTRATE COURT PROCEED ALONG P1, REJOIN N3 AT UMLAAS OWN ROAD/ CHURCH STREET, RIGHT INTO EAST STREET, LEFT IT AND PROCEED TO THE TAXI RANK AT CORNER OF BERG AND STREET, LEFT INTO OLD GREYTOWN ROAD, RIGHT INTO ON RAMP
12.3	22068T2206NE10049316 - FREDVILLE INCHANGA TO HILLCREST		
	4.1.FROM FREDVILLE TAXI RANK, TURN RIGHT INTO P1-3M, LEFT INTO P245, LEFT INTO N3, LEFT INTO M13, LEFT INTO KASSIER ROAD DROPPING PASSENGERS, RIGHT INTO OLD MAIN ROAD (R103) TOWARDS HILLCREST, LEFT INTO INANDA ROAD (M33), RIGHT INTO HILLCREST TAXI RANK AND RETURN ALONG THE SAME ROUTE TO FREDVILLE IN REVERSE.		
	4.2 FROM FREDVILLE TAXI RANK, TURN LEFT INTO P1-3 PROCEED ALONG F DROPPING PASSENGERS LEFT INTO INANDA ROAD, RIGHT INTO HILLCRES REVERSE.		
12.4	22068T2206RK10049317 - FREDVILLE INCHANGA TO PINETOWN		
	FROM FREDVILLE TAXI RANK, TURN RIGHT INTO P1-3, TURN LEFT INTO P2-5 STORES, KLOOF DROPPING PASSENGERS PASS FIELDS HILL LEFT INTO OI RANK AND RETURN ALONG THE SAME ROUTE TO FREDVILLE IN REVERSE.	LD MAIN	
12.5	22068T21004R10049318 - FREDVILLE INCHANGA TO DURBAN		
	FROM FREDVILLE TAXI RANK, TURN RIGHT INTO P1-3, TURN LEFT INTO P 2 MARIANHILL TOLL PLAZA, LEFT INTO BEREA ROAD NORTH, DROPPING PAS RIGHT INTO SERVICE ROAD BEHIND ENGLISH MARKET, JOIN UNIVERSITY AT APPROVED RANKS FOR WHICH RANK PERMITS HAVE BEEN ISSUED (500 ROAD, LEFT INTO WARWICK AVENUE, LEFT INTO CANONGATE ROAD, RIGHREVERSE.	SENGE AVENUE 0/289, 60	RS, BECOMING OLD DUTCH ROAD, RIGHT INTO MARKET ROAD, RIGHT INTO LANCERS ROAD, LEFT INTO WILLS ROAD AND RANK 10/609) AND RETURN FROM WILLS ROAD, LEFT INTO LANCERS
12.6	22068T22065P10049315 - FREDVILLE INCHANGA TO HAMMARSDALE		
	FROM FREDVILLE TAXI RANK, TURN RIGHT INTO P1-3, TURN LEFT INTO P24 HAMMARSDALE, TURN LEFT INTO KELLY ROAD AND RANK OUTSIDE BEE G		



**REGION: ALL** 

LGKZNG07-2021-MAY

1) Application Number: APP0129679

3) Applicant: NW CELE ID NO. 7912100638088

Association: LINDELANI TAXI ASSOCIATION

5) Existing Licence Holder: RB CELE

**ID NO.** 5704075680084

2) Gazette Number: LGKZNG07-2021-MAY

4) Applicant Address: 38 KINGDOM AVENUE WESTRICH 4037

Existing Licence Holder Address:

8452 OĂK CRESENT ORLANDO GARDENS SOWETO KWA-ZULU NATAL 1818

7) Type of application: DECEASED TRANSFER AND NEW OPERATING 8) Operating Licence Number: LKNKZN0142893

LICENCE

9) Vehicle Type: MINIBUS TAXI

10) 1 X 9-16 (SEATED) + 0 (STANDING)

11) Region: GREATER NORTH

12.1 2206MK21004R00049178 - LINDELANI TO DURBAN.

1.1 FROM AN INFORMAL RANK (KWANDLANZI), LINDELANI ON NEW ROAD, ALONG NEW ROAD, LEFT INTO VXAMU AVENUE, OR, (RIGHT INTO DUKUZA STREET, LEFT INTO STREET NO.106604), RIGHT INTO STREET NO.106487, ALONG STREET NO.106487, TURN RIGHT INTO STREET NO.106585, INTO STREET NO.106583, RIGHT INTO INGCEBO DRIVE, LEFT INTO NEWLANDS EXPRESS WAY, RIGHT INTO KHANGELA STREET, ALONG KHANGELA STREET, RIGHT INTO NEWLANDS EXPRESS WAY, LEFT INTO CASTLEHILL DRIVE, LEFT INTO HILLDALE DRIVE, RIGHT INTO BRIARDALE DRIVE, RIGHT INTO INANDA ROAD (M21).

6)

1.2 FROM AN INFORMAL RANK (KWANDLANZI), LINDELANI ON NEW ROAD, ALONG NEW ROAD, LEFT INTO NEWLANDS EXPRESS WAY, TURN RIGHT INTO AN UNNAMED ROAD TO THE QUARRY, ALONG THIS ROAD PASSING THE ROAD TO EMOLWENI CEMETRY, CONTINUE UNTIL THE QUARRY AND RETURN ALONG THE SAME ROUTE TO NEWLANDS EXPRESS WAY, TURN RIGHT INTO DUKUZA ROAD, TURN RIGHT INTO NEWLANDS EXPRESS WAY, TURN RIGHT INTO DUKUZA ROAD, TURN RIGHT INTO NEWLANDS EXPRESS WAY, LEFT INTO KHANGELA STREET, ALONG KHANGELA STREET, RIGHT INTO NEWLANDS EXPRESS WAY, LEFT INTO HILDALE DRIVE, RIGHT INTO BRIARDALE DRIVE, RIGHT INTO INANDA ROAD (M21).

1.3 FROM AN INFORMAL TAXI RANK ON DUKUZA STREET LINDELANI NEAR NEWLANDS EXPRESS WAY (DIRT ROAD), ALONG DUKUZA STREET, INTO VXAMU AVENUE, RIGHT INTO STREET NO.106487. ALONG STREET NO.106487, TURN RIGHT INTO STREET NO.106585, INTO STREET NO.106583, RIGHT INTO INGCEBO DRIVE, LEFT INTO NEWLANDS EXPRESS WAY, RIGHT INTO KHANGELA STREET, ALONG KHANGELA STREET, RIGHT INTO NEWLANDS EXPRESS WAY, LEFT INTO CASTLEHILL DRIVE, LEFT INTO HILLDALE DRIVE, RIGHT INTO BRIARDALE DRIVE, RIGHT INTO INANDA ROAD (M21).

N.B. ALL THE ROUTES BELOW ORIGINATE FROM THE ABOVE STARTING POINTS.

ALTERNATE ROUTE: 1.4 FORWARD ROUTE INANDA ROAD (M21), INTO INANDA HIGHWAY, BACK INTO INANDA ROAD (M21), INTO SEA COW LAKE ROAD, RIGHT INTO NORTH COAST ROAD, INTO UMGENI ROAD (R102), INTO SOLDIERS WAY, RIGHT INTO PINE STREET INTO FIELD STREET AND PROCEED TO SOLDIERS WAY TAXI RANK, OR FIELD STREET, LEFT INTO LEOPOLD STREET, RIGHT INTO WARWICK AVENUE, LEFT INTO ETNA LANE PROCEEDING TO WARWICK AVENUE/CANONGATE ROAD TAXI RANK.

1.5 FROM INANDA ROAD (M21), INTO INANDA HIGHWAY, BACK INTO INANDA ROAD (M21), RIGHT INTO AN ON-RAMP TO THE N2, LEFT INTO NEW UMGENI ROAD (M19), ALONG M19, RIGHT INTO ALPINE ROAD (M10), INTO BRICKFIELD ROAD, RIGHT INTO RANDLES ROAD, LEFT INTO AN ON-RAMP.

12.2 2206MK2206M100049179 - LINDELANI TO POINT

FROM INANDA ROAD (M21), INTO INANDA HIGHWAY, BACK INTO INANDA ROAD (M21), INTO SEA COW LAKE ROAD, RIGHT ITNO NORTH COAST ROAD, INTO UMGENI ROAD, LEFT INTO ARGYLE ROAD, RIGHT INTO BRICKHILL ROAD, INTO POINT ROAD, RIGHT INTO BAY TERRACE, RIGHT INTO STANGER STREET, LEFT INTO ORDINANCE ROAD, LEFT INTO SOLDIERS WAY, RIGHT INTO QUEEN STREET, RIGHT INTO FIELD STREET, AND PROCEED TO SOLDIERS WAY TAXI RANK, OR, LEFT INTO LEOPOLD STREET, RIGHT INTO WARWICK AVENUE, LEFT INTO ETNA LANE AND PROCEED TO WARWICK AVENUE/CANONGATE TAXI RANK.



LGKZNG07-2021-MAY

**REGION: ALL** 

### 2206MK21004R00049182 - LINDELANI TO DURBAN

FORWARD ROUTE A
FROM AN INFORMAL RANK (KWANDLANZI) ON NEW ROAD, ALONG NEW ROAD, LEFT INTO VXAMU AVENUE, OR, (RIGHT INTO DUKUZA STREET, LEFT INTO STREET NO.106604), RIGHT INTO STREET NO.106407, ALONG STREET NO.106487, TURN RIGHT INTO STREET NO.106585, INTO STREET NO.106583, RIGHT INTO INGCEBO DRIVE, LEFT INTO NEWLANDS EXPRESS WAY, RIGHT INTO KHANGELA STREET, ALONG KHANGELA STREET, RIGHT INTO NEWLANDS EXPRESS WAY, LEFT INTO CASTLEHILL DRIVE, LEFT INTO HILLDALE DRIVE, RIGHT INTO BRIARDALE DRIVE, RIGHT INTO INANDA ROAD (M21)

1.2 FROM AN INFORMAL RANK (KWANDLANZI) LINDELANI ON NEW ROAD, ALONG NEW ROAD, LEFT INTO NEWLANDS EXPRESS WAY, TURN RIGHT INTO AN UNNAMED ROAD TO THE QUARRY, ALONG THIS ROAD PASSING THE ROAD TO EMOLWENI CEMETERY, CONTINUE UNTIL THE QUARRY AND RETURN ALONG THE SAME ROUTE TO NEWLANDS EXPRESS WAY, TURN RIGHT INTO DIVIZA ROAD, TURN RIGHT INTO NEWLANDS EXPRESS WAY, TURN RIGHT INTO DIVIZA ROAD, TURN RIGHT INTO NEWLANDS EXPRESS WAY, LEFT INTO KHANGELA STREET, ALONG KHANGELA STREET, RIGHT INTO NEWLANDS EXPRESS WAY, LEFT INTO CASTLEHILL DRIVE, RIGHT INTO HILDALE DRIVE, RIGHT INTO BRIADALE DRIVE, RIGHT INTO INANDA ROAD (M21).

1.3 FORWARD ROUTE FROM INFORMAL TAXI RANK ON DUKUZA STREET LINDELANI NEAR NEWLANDS EXPRESS WAY (DIRT ROAD), ALONG DUKUZA STREET, INTO VXAMU AVENUE, RIGHT INTO STREET NO 106487, ALONG STREET NO 106487, TURN RIGHT INTO STREET NO 106688, INTO STREET NO 106583, RIGHT INTO STREET NO 106583, RIGHT INTO INGCEBO DRIVE, LEFT INTO NEWLANDS EXPRESS WAY, RIGHT INTO KHANGELA STREET, ALONG KHANGELA STREET, RIGHT INTO NEWLANDS EXPRESS WAY, LEFT INTO CASTLEHILL DRIVE, LEFT INTO HILLDALE DRIVE, RIGHT INTO BRIADALE DRIVE, RIGHT INTO INANDA

ROAD (21). NB ALL THE ROUTES BELOW ORIGINATE FROM THE ABOVE STARTING POINTS.

#### ALTERNATE ROUTE

1.4. FORWARD ROUTE
INANDA ROAD (M21), INTO INANDA HIGHWAY, BACK INTO INANDA ROAD (M21), INTO SEA COWALAKE ROAD, RIGHT INTO NORTH COAST ROAD, INTO
UMGENI ROAD (R102), INTO SOLDIERS WAY TAXIRANK, OR FIELD STREET, LEFT INTO LEOPOLD STREET, RIGHT INTO WARWICK AVENUE, LEFT INTO
ETNA LANE PROCEEDING TO WARWICK AVENUE/CANONGATE ROAD TAXI RANK.

1.5 FORWARD ROUTE
INANDA ROAD (M21), INTO INANDA HIGHWAY, BACK INTO INANDA ROAD (M21), RIGHT INTO AN ON RAMP TO THE N2, LEFT INTO NEW UMGENI ROAD
(M19), ALONG M19, RIGHT INTO ALPINE ROAD (M10), INTO BRICKFIELD ROAD, RIGHT INTO RANDLES ROAD, LEFT INTO AN ON RAMP TO THE N3,
EASTBOUND, ALONG THE N3, INTO COMMERCIAL RAO, LEFT INTO FIELD STREET, AND PROCEED TO SOLDIERS WAY TAXI RANK, OR ALONG FIELD
STREET, LEFT INTO LEOPOLD STREET, RIGHT INTO WARWICK AVENUE, LEFT INTO ETNA AND PROCEED TO WARWICK AVENUE/CANONGATE ROAD
TAXI RANK.

1.6 FORWARD ROUTE
INANDA ROAD (21), INTO INANDA HIGHWAY, BACK INTO INANDA ROAD (M21), RIGHT INTO THE ON RAMP TO THE N2, ALONG THE N2, LEFT INTO N3
OFF-RAMP, ALONG THE N3, INTO COMMERCIAL ROAD, LEFT INTO FIELD STREET AND PROCEED TO SOLDIERS WAY, OR ALONG FIELD STREET, LEFT
INTO LEOPOLD STREET, RIGHT INTO WARWICK AVENUE, LEFT INTO ETNA LANE AND PROCEED TO WARWICK AVENUE/CANONGATE ROAD TAXI

N.B. ALL THE ROUTES BELOW (ROUTES 1-7) ORIGINATE FROM THE ABOVE ROUTES. A. B OR C.

### FORWARD ROUTE 1A

FORWARD ROUTE TA
INANDA ROAD (M21), INTO INANDA HIGHWAY, BACK INTO INANDA ROAD (M21) INTO SEA COW LAKE ROAD, RIGHT INTO NORTH COAST ROAD, INTO
UMGENI ROAD, INTO SOLDIERS WAY, RIGHT INTO FIELD STREET AND PROCEED TO SOLDIERS WAY TAXI RANK, OR ALONG FIELD STREET, LEFT INTO
LEOPOLD STREET, RIGHT INTO WARWICK AVENUE, LEFT INTO ETNA LANE PROCEEDING TO WARWICK AVENUE/CANONGATE ROAD TAXI RANK. A, B

### FORWARD BOLITE 1B

FORWARD ROUTE 1B
INANDA ROAD (M21) INTO INANDA HIGHWAY, BACK INTO INANDA ROAD (M21), RIGHT INTO AN ON-RAMP TO THE N2, LEFT INTO NEW UMGENI ROAD
(M19), ALONG M19, RIGHT INTO ALPINE ROAD (M10), INTO BRICKFIELAD ROAD, RIGHT INTO RANDLES ROAD, LEFT INTO AN ON-RAMPT O THE N3,
EASTBOUND, ALONG THE N5, INTO COMMERCIAL ROAD, LEFT INTO FIELD STREET AND PROCEED TO SOLDIERS WAY TAXI RANK, OR ALONG FIELD
STREET, LEFT INTO LEOPOLD STREET, RIGHT INTO WARWICK AVENUE, LEFT INTO ETNA LANE PROCEEDING TO WARWICK AVENUE/CANONGATE
ROAD TAXI RANK.
FORWARD ROUTE 1C

INANDA ROAD (M21) INTO INANDA HIGHWAY, BACK INTO INANDA ROAD (M21), RIGHT INTO AN ON-RAMP TO THE N2, ALONG THE N2, LEFT INTO THE N3 OFF-RAMP, ALONG THE N3, INTO COMMERCIAL ROAD, LEFT INTO FIELD STREET AND PROCEED TO SOLDIERS WAY, OR. ALONG FIELD STREET, LEFT INTO LEOPOLD STREET, RIGHT INTO WARWICK AVENUE/ CANONGATE ROAD TAXI RANK

#### 12.4 2206MK2206U800049183 - LINDELANI TO UMHLANGA ROCKS

ALONG THE ROUTES DESCRIBED IN (A, B OR C) ABOVE, INTO NEWLANDE EXPRESS WAY, LEFT INTO MPANGELE ROAD, ALONG MPANGELE ROAD, LEFT INTO MALANDELA ROAD, ALONG MALANDELA ROAD, RIGHT INTO THE ON-RAMP TO KWAMASHU HIGHWAY (M25), ALONG M25 INTO R102, LEFT INTO RINALDO ROAD, LEFT INTO UMHLANGA ROCKS DRIVE (M12), INTO LIGHTHOUSE ROAD TO AN APPROVED TAXI RANK ON TANAGER WAY.

FROM KWAMASHU HIGHWAY (M25), LEFT INTO THE ON-RAMP TO THE NATIONAL ROUTE (N2), ALONG THE N2, LEFT INTO THE OFF-RAMP TO M41, RIGHT ITNO M41, ALONG M41, LEFT INTO UMHLANGA ROCKS DRIVE OFF-RAMP, TURN LEFT INTO UMHLANGA ROCKS DRIVE, ALONG UMHLANGA ROCKS DRIVE, TURN RIGHT INTO LIGHTHOUSE ROAD, LEFT INTO TANAGER WAY AND PROCEED TO THE END POINT ON TANAGER WAY DIRECT AND RETURN ALONG THE SAME ROUTE IN REVERSE

12.5 2206MK2206SA00049184 - LINDELANI TO PHOENIX TAXI RANK

### FORWARD

FORWARD INTO DEFINE THE PROPERTY OF THE PROPER

12.6 2206MK21004R00049185 - LINDELANI TO DURBAN METRO

N.B. ALL THE ROUTES BELOW (ROUTES 1-7) ORIGINATE FROM THE ABOVE ROUTES. A, B OR C.

FORWARD ROUTE 1A

INANDA ROAD (M21), INTO INANDA HIGHWAY, BACK INTO INANDA ROAD (M21) INTO SEA COW LAKE ROAD, RIGHT INTO NORTH COAST ROAD, INTO UMGENI ROAD, INTO SOLDIERS WAY, RIGHT INTO FIELD STREET AND PROCEED TO SOLDIERS WAY TAXI RANK, OR ALONG FIELD STREET, LEFT INTO LEOPOLD STREET, RIGHT INTO WARWICK AVENUE, LEFT INTO ETNA LANE PROCEEDING TO WARWICK AVENUE/CANONGATE ROAD TAXI RANK.

12.7

2206MK2206SA00049192 - FORWARD ROUTE
3. LINDELANI TO PHOENIX TAXI RANK
FROM LINDELANI TO PHOENIX TAXI RANK
FROM LINDELANI TAXI RANK ON DUKUZA STREET, ALONG DUKUZA STREET, INTO VXAMU DRIVE, RIGHT INTO IHOLBHE DRIVE, RIGHT INTO
ITHENDELE DRIVE, LEFT INTO NTUZUMA ACCESS ROAD, INTO INDUSTRIAL PARK ROAD, LEFT ONTO PHOENIX HIGHWAY, RIGHT INTO PARTHENON
STREET, LEFT AND PROCEED TO PHOENIX TAXI RANK DIRECT AND RETURN ALONG THE SAME ROUTE IN REVERSE.



LGKZNG07-2021-MAY REGION: ALL

| 12.8 | 2206MK2206U800049193 - LINDELANI TO UMHLANGA ROCKS

FROM LINDELANI TAXI RANK, ALONG THE ROUTES DESCRIBED IN ABOVE, INTO NEWLANDS EXPRESS WAY, LEFT INTO MPANGELE ROAD, ALONG MPANGELE ROAD, LEFT INTO MALANDELA ROAD, ALONG MALANDELA ROAD, RIGHT INTO THE ON-RAMP TO KWAMASHU HIGHWAY (M25), ALONG M25 INTO R102, LEFT INTO RINALDO ROAD, LEFT INTO UMHLANGA ROCKS DRIVE, ALONG UMHLANGA ROCKS DRIVE (M12), INTO LIGHTHOUSE ROAD, LEFT INTO TANAGER WAY AND PROCEED TO AN APPROVED TAXI RANK ON TANAGER WAY DIRECT AND RETURN ALONG THE SAME ROUTE IN REVERSE ALT TENNATE

ALLEANALE
KWAMASHU HIGHWAY (M25), LEFT INTO THE ON-RAMP TO THE NATIONAL ROUTE (N2), ALONG THE N2, LEFT INTO THE OFF-RAMP TO M41, RIGHT
INTO M41, ALONG M41, LEFT INTO UMHLANGA ROCKS DRIVE OFF-RAMP, TURN LEFT INTO UMHLANGA ROCKS DRIVE, ALONG UMHLANGA ROCKS
DRIVE, TURN RIGHT INTO LIGHTHOUSE ROAD, LEFT INTO TANAGER WAY AND PROCEED TO THE APPROVED TAXI RANK ON TANAGER WAY DIRECT
AND RETURN ALONG THE SAME ROUTE IN REVERSE.

12.9 2206MK2209WC00049194 - LINDELANI TO ISIPINGO

FROM LINDELANI TAXI RANK, ALONG THE ROUTES WITHIN LINDELANI AS PER 3,4 AND 5 DESCRIBED ABOVE, INTO INANDA ROAD (M21), INTO INANDA HIGHWAY, INTO INANDA ROAD, TURN RIGHT INTO THE N2 ON-RAMP, INTO THE N2, ALONG THE N2, TURN LEFT INTO PROSPECTON/ISIPINGO OFF-RAMP, TURN RIGHT INTO PROSPECTON ROAD (R102), ALONG PROSPECTON ROAD, TURN LEFT INTO OLD SOUTH COAST ROAD AND PROCEED TO THE APPROVED TAXI RANK IN ISIPINGO CENTRAL BUSINESS DISTRICT DIRECT AND RETURN ALONG THE SAME ROUTE IN REVERSE.



LGKZNG07-2021-MAY

**REGION: ALL** 

1) Application Number: APP0129685

Applicant: NW CELE 3) ID NO. 7912100638088

Association: LINDELANI TAXI ASSOCIATION

Existing Licence Holder: RB CELE ID NO. 5704075680084 5)

Type of application: DECEASED TRANSFER AND NEW OPERATING LICENCE

Vehicle Type: MINIBUS TAXI

Region: GREATER NORTH 11)

7)

Gazette Number: LGKZNG07-2021-MAY 2)

Applicant Address: 4) LOT 1219 38 KINGDOM AVENUE

WESTRICH 4037

Existing Licence Holder Address: 8452 OAK CRESENT 6)

ORLANDO GARDENS SOWETO KWA-ZULU NATAL 1818

Operating Licence Number: LKNKZN0142897 8)

10) 1 X 9-16 (SEATED) + 0 (STANDING)

12.1 2206MK21004R00049178 - LINDELANI TO DURBAN.

> 1.1 FROM AN INFORMAL RANK (KWANDLANZI), LINDELANI ON NEW ROAD, ALONG NEW ROAD, LEFT INTO VXAMU AVENUE, OR, (RIGHT INTO DUKUZA STREET, LEFT INTO STREET NO.106604), RIGHT INTO STREET NO.106487, ALONG STREET NO.106487, TURN RIGHT INTO STREET NO.106585, INTO STREET NO.106583, RIGHT INTO INGCEBO DRIVE, LEFT INTO NEWLANDS EXPRESS WAY, RIGHT INTO KHANGELA STREET, ALONG KHANGELA STREET, RIGHT INTO NEWLANDS EXPRESS WAY, LEFT INTO CASTLEHILL DRIVE, LEFT INTO HILLDALE DRIVE, RIGHT INTO BRIARDALE DRIVE, RIGHT

> 1.2 FROM AN INFORMAL RANK (KWANDLANZI), LINDELANI ON NEW ROAD, ALONG NEW ROAD, LEFT INTO NEWLANDS EXPRESS WAY, TURN RIGHT INTO AN UNNAMED ROAD TO THE QUARRY, ALONG THIS ROAD PASSING THE ROAD TO EMOLWENI CEMETRY, CONTINUE UNTIL THE QUARRY AND RETURN ALONG THE SAME ROUTE TO NEWLANDS EXPRESS WAY, TURN RIGHT INTO NEWLANDS EXPRESS WAY, TURN RIGHT INTO DUKUZA ROAD, TURN RIGHT INTO NEWLANDS EXPRESS WAY, LEFT INTO KHANGELA STREET, ALONG KHANGELA STREET, RIGHT INTO NEWLANDS EXPRESS WAY, LEFT INTO KHANGELA STREET, RIGHT INTO NADA ROAD (M21).

> 1.3 FROM AN INFORMAL TAXI RANK ON DUKUZA STREET LINDELANI NEAR NEWLANDS EXPRESS WAY (DIRT ROAD), ALONG DUKUZA STREET, INTO VXAMU AVENUE, RIGHT INTO STREET NO.106585, INTO STREET NO.106583, RIGHT INTO INGCEBO DRIVE, LEFT INTO NEWLANDS EXPRESS WAY, RIGHT INTO KHANGELA STREET, ALONG KHANGELA STREET, RIGHT INTO NEWLANDS EXPRESS WAY, LEFT INTO CASTLEHILL DRIVE, LEFT INTO HILLDALE DRIVE, RIGHT INTO BRIARDALE DRIVE, RIGHT INTO INANDA ROAD (M21)

N.B. ALL THE ROUTES BELOW ORIGINATE FROM THE ABOVE STARTING POINTS.

ALTERNATE ROUTE: 1.4 FORWARD ROUTE INANDA ROAD (M21), INTO INANDA HIGHWAY, BACK INTO INANDA ROAD (M21), INTO SEA COW LAKE ROAD, RIGHT INTO NORTH COAST ROAD, INTO UMGENI ROAD (R102), INTO SOLDIERS WAY, RIGHT INTO PINE STREET INTO FIELD STREET AND PROCEED TO SOLDIERS WAY TAXI RANK, OR FIELD STREET, LEFT INTO LEOPOLD STREET, RIGHT INTO WARWICK AVENUE, LEFT INTO ETNA LANE PROCEEDING TO WARWICK AVENUE/CANONGATE ROAD TAXI RANK

1.5 FROM INANDA ROAD (M21), INTO INANDA HIGHWAY, BACK INTO INANDA ROAD (M21), RIGHT INTO AN ON-RAMP TO THE N2, LEFT INTO NEW UMGENI ROAD (M19), ALONG M19, RIGHT INTO ALPINE ROAD (M10), INTO BRICKFIELD ROAD, RIGHT INTO RANDLES ROAD, LEFT INTO AN ON-RAMP.

12.2 2206MK2206M100049179 - LINDELANLTO POINT

> FROM INANDA ROAD (M21), INTO INANDA HIGHWAY, BACK INTO INANDA ROAD (M21), INTO SEA COW LAKE ROAD, RIGHT ITNO NORTH COAST ROAD, INTO UMGENI ROAD, LEFT INTO ARGYLE ROAD, RIGHT INTO BRICKHILL ROAD, INTO POINT ROAD, RIGHT INTO BAY TERRACE, RIGHT INTO STANGER STREET, LEFT INTO ORDINANCE ROAD, LEFT INTO SOLDIERS WAY, RIGHT INTO QUEEN STREET, RIGHT INTO FIELD STREET, AND PROCEED TO SOLDIERS WAY TAX! RANK, OR, LEFT INTO LEOPOLD STREET, RIGHT INTO WARWICK AVENUE, LEFT INTO ETNA LANE AND PROCEED TO WARWICK AVENUE/CANONGATE TAXI RANK.



LGKZNG07-2021-MAY

**REGION: ALL** 

### 2206MK21004R00049182 - LINDELANI TO DURBAN

FORWARD ROUTE A
FROM AN INFORMAL RANK (KWANDLANZI) ON NEW ROAD, ALONG NEW ROAD, LEFT INTO VXAMU AVENUE, OR, (RIGHT INTO DUKUZA STREET, LEFT INTO STREET NO.106604), RIGHT INTO STREET NO.106407, ALONG STREET NO.106487, TURN RIGHT INTO STREET NO.106585, INTO STREET NO.106583, RIGHT INTO INGCEBO DRIVE, LEFT INTO NEWLANDS EXPRESS WAY, RIGHT INTO KHANGELA STREET, ALONG KHANGELA STREET, RIGHT INTO NEWLANDS EXPRESS WAY, LEFT INTO CASTLEHILL DRIVE, LEFT INTO HILLDALE DRIVE, RIGHT INTO BRIARDALE DRIVE, RIGHT INTO INANDA ROAD (M21).

1.2 FROM AN INFORMAL RANK (KWANDLANZI) LINDELANI ON NEW ROAD, ALONG NEW ROAD, LEFT INTO NEWLANDS EXPRESS WAY, TURN RIGHT INTO AN UNNAMED ROAD TO THE QUARRY, ALONG THIS ROAD PASSING THE ROAD TO EMOLWENI CEMETERY, CONTINUE UNTIL THE QUARRY AND RETURN ALONG THE SAME ROUTE TO NEWLANDS EXPRESS WAY, TURN RIGHT INTO DIVIZA ROAD, TURN RIGHT INTO NEWLANDS EXPRESS WAY, TURN RIGHT INTO DIVIZA ROAD, TURN RIGHT INTO NEWLANDS EXPRESS WAY, LEFT INTO KHANGELA STREET, ALONG KHANGELA STREET, RIGHT INTO NEWLANDS EXPRESS WAY, LEFT INTO CASTLEHILL DRIVE, RIGHT INTO HILDALE DRIVE, RIGHT INTO BRIADALE DRIVE, RIGHT INTO INANDA ROAD (M21).

1.3 FORWARD ROUTE FROM INFORMAL TAXI RANK ON DUKUZA STREET LINDELANI NEAR NEWLANDS EXPRESS WAY (DIRT ROAD), ALONG DUKUZA STREET, INTO VXAMU AVENUE, RIGHT INTO STREET NO 106487, ALONG STREET NO 106487, TURN RIGHT INTO STREET NO 106688, INTO STREET NO 106583, RIGHT INTO STREET NO 106583, RIGHT INTO INGCEBO DRIVE, LEFT INTO NEWLANDS EXPRESS WAY, RIGHT INTO KHANGELA STREET, ALONG KHANGELA STREET, RIGHT INTO NEWLANDS EXPRESS WAY, LEFT INTO CASTLEHILL DRIVE, LEFT INTO HILLDALE DRIVE, RIGHT INTO BRIADALE DRIVE, RIGHT INTO INANDA

ROAD (21). NB ALL THE ROUTES BELOW ORIGINATE FROM THE ABOVE STARTING POINTS.

#### ALTERNATE ROUTE

1.4. FORWARD ROUTE
INANDA ROAD (M21), INTO INANDA HIGHWAY, BACK INTO INANDA ROAD (M21), INTO SEA COWALAKE ROAD, RIGHT INTO NORTH COAST ROAD, INTO
UMGENI ROAD (R102), INTO SOLDIERS WAY TAXIRANK, OR FIELD STREET, LEFT INTO LEOPOLD STREET, RIGHT INTO WARWICK AVENUE, LEFT INTO
ETNA LANE PROCEEDING TO WARWICK AVENUE/CANONGATE ROAD TAXI RANK.

1.5 FORWARD ROUTE
INANDA ROAD (M21), INTO INANDA HIGHWAY, BACK INTO INANDA ROAD (M21), RIGHT INTO AN ON RAMP TO THE N2, LEFT INTO NEW UMGENI ROAD
(M19), ALONG M19, RIGHT INTO ALPINE ROAD (M10), INTO BRICKFIELD ROAD, RIGHT INTO RANDLES ROAD, LEFT INTO AN ON RAMP TO THE N3,
EASTBOUND, ALONG THE N3, INTO COMMERCIAL RAO, LEFT INTO FIELD STREET, AND PROCEED TO SOLDIERS WAY TAXI RANK, OR ALONG FIELD
STREET, LEFT INTO LEOPOLD STREET, RIGHT INTO WARWICK AVENUE, LEFT INTO ETNA AND PROCEED TO WARWICK AVENUE/CANONGATE ROAD
TAXI RANK.

1.6 FORWARD ROUTE
INANDA ROAD (21), INTO INANDA HIGHWAY, BACK INTO INANDA ROAD (M21), RIGHT INTO THE ON RAMP TO THE N2, ALONG THE N2, LEFT INTO N3
OFF-RAMP, ALONG THE N3, INTO COMMERCIAL ROAD, LEFT INTO FIELD STREET AND PROCEED TO SOLDIERS WAY, OR ALONG FIELD STREET, LEFT
INTO LEOPOLD STREET, RIGHT INTO WARWICK AVENUE, LEFT INTO ETNA LANE AND PROCEED TO WARWICK AVENUE/CANONGATE ROAD TAXI

N.B. ALL THE ROUTES BELOW (ROUTES 1-7) ORIGINATE FROM THE ABOVE ROUTES. A, B OR C.

### FORWARD ROUTE 1A

FORWARD ROUTE TA
INANDA ROAD (M21), INTO INANDA HIGHWAY, BACK INTO INANDA ROAD (M21) INTO SEA COW LAKE ROAD, RIGHT INTO NORTH COAST ROAD, INTO
UMGENI ROAD, INTO SOLDIERS WAY, RIGHT INTO FIELD STREET AND PROCEED TO SOLDIERS WAY TAXI RANK, OR ALONG FIELD STREET, LEFT INTO
LEOPOLD STREET, RIGHT INTO WARWICK AVENUE, LEFT INTO ETNA LANE PROCEEDING TO WARWICK AVENUE/CANONGATE ROAD TAXI RANK. A, B

### FORWARD BOLITE 1B

FORWARD ROUTE 1B
INANDA ROAD (M21) INTO INANDA HIGHWAY, BACK INTO INANDA ROAD (M21), RIGHT INTO AN ON-RAMP TO THE N2, LEFT INTO NEW UMGENI ROAD
(M19), ALONG M19, RIGHT INTO ALPINE ROAD (M10), INTO BRICKFIELAD ROAD, RIGHT INTO RANDLES ROAD, LEFT INTO AN ON-RAMPT O THE N3,
EASTBOUND, ALONG THE N5, INTO COMMERCIAL ROAD, LEFT INTO FIELD STREET AND PROCEED TO SOLDIERS WAY TAXI RANK, OR ALONG FIELD
STREET, LEFT INTO LEOPOLD STREET, RIGHT INTO WARWICK AVENUE, LEFT INTO ETNA LANE PROCEEDING TO WARWICK AVENUE/CANONGATE
ROAD TAXI RANK.
FORWARD ROUTE 1C

INANDA ROAD (M21) INTO INANDA HIGHWAY, BACK INTO INANDA ROAD (M21), RIGHT INTO AN ON-RAMP TO THE N2, ALONG THE N2, LEFT INTO THE N3 OFF-RAMP, ALONG THE N3, INTO COMMERCIAL ROAD, LEFT INTO FIELD STREET AND PROCEED TO SOLDIERS WAY, OR. ALONG FIELD STREET, LEFT INTO LEOPOLD STREET, RIGHT INTO WARWICK AVENUE/ CANONGATE ROAD TAXI RANK

#### 12.4 2206MK2206U800049183 - LINDELANI TO UMHLANGA ROCKS

ALONG THE ROUTES DESCRIBED IN (A, B OR C) ABOVE, INTO NEWLANDE EXPRESS WAY, LEFT INTO MPANGELE ROAD, ALONG MPANGELE ROAD, LEFT INTO MALANDELA ROAD, ALONG MALANDELA ROAD, RIGHT INTO THE ON-RAMP TO KWAMASHU HIGHWAY (M25), ALONG M25 INTO R102, LEFT INTO RINALDO ROAD, LEFT INTO UMHLANGA ROCKS DRIVE (M12), INTO LIGHTHOUSE ROAD TO AN APPROVED TAXI RANK ON TANAGER WAY.

FROM KWAMASHU HIGHWAY (M25), LEFT INTO THE ON-RAMP TO THE NATIONAL ROUTE (N2), ALONG THE N2, LEFT INTO THE OFF-RAMP TO M41, RIGHT ITNO M41, ALONG M41, LEFT INTO UMHLANGA ROCKS DRIVE OFF-RAMP, TURN LEFT INTO UMHLANGA ROCKS DRIVE, ALONG UMHLANGA ROCKS DRIVE, TURN RIGHT INTO LIGHTHOUSE ROAD, LEFT INTO TANAGER WAY AND PROCEED TO THE END POINT ON TANAGER WAY DIRECT AND RETURN ALONG THE SAME ROUTE IN REVERSE

12.5 2206MK2206SA00049184 - LINDELANI TO PHOENIX TAXI RANK

### FORWARD

FORWARD INTO DEFINE THE PROPERTY OF THE PROPER

12.6 2206MK21004R00049185 - LINDELANI TO DURBAN METRO

### N.B. ALL THE ROUTES BELOW (ROUTES 1-7) ORIGINATE FROM THE ABOVE ROUTES. A, B OR C.

FORWARD ROUTE 1A

INANDA ROAD (M21), INTO INANDA HIGHWAY, BACK INTO INANDA ROAD (M21) INTO SEA COW LAKE ROAD, RIGHT INTO NORTH COAST ROAD, INTO UMGENI ROAD, INTO SOLDIERS WAY, RIGHT INTO FIELD STREET AND PROCEED TO SOLDIERS WAY TAXI RANK, OR ALONG FIELD STREET, LEFT INTO LEOPOLD STREET, RIGHT INTO WARWICK AVENUE, LEFT INTO ETNA LANE PROCEEDING TO WARWICK AVENUE/CANONGATE ROAD TAXI RANK.

### 12.7

2206MK2206SA00049192 - FORWARD ROUTE
3. LINDELANI TO PHOENIX TAXI RANK
FROM LINDELANI TO PHOENIX TAXI RANK
FROM LINDELANI TAXI RANK ON DUKUZA STREET, ALONG DUKUZA STREET, INTO VXAMU DRIVE, RIGHT INTO IHOLBHE DRIVE, RIGHT INTO
ITHENDELE DRIVE, LEFT INTO NTUZUMA ACCESS ROAD, INTO INDUSTRIAL PARK ROAD, LEFT ONTO PHOENIX HIGHWAY, RIGHT INTO PARTHENON
STREET, LEFT AND PROCEED TO PHOENIX TAXI RANK DIRECT AND RETURN ALONG THE SAME ROUTE IN REVERSE.



LGKZNG07-2021-MAY REGION: ALL

| 12.8 | 2206MK2206U800049193 - LINDELANI TO UMHLANGA ROCKS

FROM LINDELANI TAXI RANK, ALONG THE ROUTES DESCRIBED IN ABOVE, INTO NEWLANDS EXPRESS WAY, LEFT INTO MPANGELE ROAD, ALONG MPANGELE ROAD, LEFT INTO MALANDELA ROAD, ALONG MALANDELA ROAD, RIGHT INTO THE ON-RAMP TO KWAMASHU HIGHWAY (M25), ALONG M25 INTO R102, LEFT INTO RINALDO ROAD, LEFT INTO UMHLANGA ROCKS DRIVE, ALONG UMHLANGA ROCKS DRIVE (M12), INTO LIGHTHOUSE ROAD, LEFT INTO TANAGER WAY AND PROCEED TO AN APPROVED TAXI RANK ON TANAGER WAY DIRECT AND RETURN ALONG THE SAME ROUTE IN REVERSE ALTERNATE

ALLEANALE
KWAMASHU HIGHWAY (M25), LEFT INTO THE ON-RAMP TO THE NATIONAL ROUTE (N2), ALONG THE N2, LEFT INTO THE OFF-RAMP TO M41, RIGHT
INTO M41, ALONG M41, LEFT INTO UMHLANGA ROCKS DRIVE OFF-RAMP, TURN LEFT INTO UMHLANGA ROCKS DRIVE, ALONG UMHLANGA ROCKS
DRIVE, TURN RIGHT INTO LIGHTHOUSE ROAD, LEFT INTO TANAGER WAY AND PROCEED TO THE APPROVED TAXI RANK ON TANAGER WAY DIRECT
AND RETURN ALONG THE SAME ROUTE IN REVERSE.

12.9 2206MK2209WC00049194 - LINDELANI TO ISIPINGO

FROM LINDELANI TAXI RANK, ALONG THE ROUTES WITHIN LINDELANI AS PER 3,4 AND 5 DESCRIBED ABOVE, INTO INANDA ROAD (M21), INTO INANDA HIGHWAY, INTO INANDA ROAD, TURN RIGHT INTO THE N2 ON-RAMP, INTO THE N2, ALONG THE N2, TURN LEFT INTO PROSPECTON/ISIPINGO OFF-RAMP, TURN RIGHT INTO PROSPECTON ROAD (R102), ALONG PROSPECTON ROAD, TURN LEFT INTO OLD SOUTH COAST ROAD AND PROCEED TO THE APPROVED TAXI RANK IN ISIPINGO CENTRAL BUSINESS DISTRICT DIRECT AND RETURN ALONG THE SAME ROUTE IN REVERSE. 3)

5)



# **GAZETTE**

**REGION: ALL** 

LGKZNG07-2021-MAY

1) Application Number: APP0129765

Applicant: TM BUTHELEZI ID NO. 5711275805080

Association: NEWLANDS-WEST TAXI ASSOCIATION

Gazette Number: LGKZNG07-2021-MAY 2)

**Applicant Address:** 4) E418 UMLAZI TOWNSHIP UMLAZI

4066

**Existing Licence Holder Address:** NOT APPLICABLE 6)

Type of application: NEW OPERATING LICENCE 7)

**Existing Licence Holder:** NOT APPLICABLE **ID NO.** NOT APPLICABLE

Vehicle Type: MINIBUS TAXI 9)

8) Operating Licence Number: LKNKZN015947

1 X 9-16 (SEATED) + 0 (STANDING) 10)

Region: GREATER NORTH 11)

12.1 2206LA21004R00049135 - NEWLANDS WEST TO DURBAN

2206LA21004R00049135 - NEWLANDS WEST TO DURBAN FROM NEWLANDS WEST TO DURBAN TO ALL THE ROUTES WITHIN THE NEWLANDS WEST AREA INTO NEWLANDS WEST DRIVE RIGHT INTO INANDA ROAD (M21)AND ALONG ANY OF THE FOLLOWING ROUTES: I. RIGHT INTO THE N2 LEFT INTO UMGENI ROAD, RIGHT INTO ALPINE ROAD INTO BRICKFIELD ROAD LEFT INTO RAMSAY AVENUE, INTO BEREA ROAD NORTH INTO OLD DUTCH ROAD INTO ALICE STREET AND PROCEED TO RANK NO.69 ON ALICE STREET OR ALONG ALICE STREET RIGHT INTO SOLDIERS WAY, RIGHT INTO PINE STREET, RIGHT INTO FIELD STREET AND PROCEED TO THE TAXI STOP ON FIELD STREET.

(RESTRICTED FROM PICKING UP ON FORWARD LEG BETWEEN ALPINE ROAD AND BRICKFIELD ROAD) (RE RESTRICTED FROM SETTING DOWN ON RETURN LEG BETWEEN ALPINE AND BRICKFIELD ROAD).

II. RIGHT INTO THE N2 LEFT INTO UMGENI ROAD (M19) OR ALONG INANDA ROAD, INTO SEA COW ROAD, RIGHT INTO NORTH COAST ROAD, INTO UMGENI ROAD, SOLDIERS WAY, RIGHT INTO PINE STREET, RIGHT INTO FIELD STREET, AND PROCEED TO THE TAXI STOP ON FIELD STREET OR PROCEED ALONG FIELD STREET, LEFT INTO QUEEN STREET, RIGHT INTO RUSSEL STREET, RIGHT INTO ALICE STREET AND PROCEED TO RANK NO.69 ON ALICE STREET.

(RESTRICTED FROM PICKING UP ON FORWARD LEG ALONG UMGENI ROAD. RE RESTRICTED FROM SETTING DOWN ON RETURN LEG ALONG UMGENI

ON THE RETURN TRIP TO NEWLANDS WEST, NO PASSENGERS MAY BE SET DOWN UNTIL REACHING NEWLANDS WEST DRIVE OR BRIARDALE DRIVE. 12.2 2206LA21004R00049136 - DURBAN TO NEWLANDS

FROM RANK NO.69 ALICE STREET, RIGHT INTO SOLDIERS WAY, RIGHT INTO LEOPOLD STREET, INTO CANONGATE ROAD, INTO THE N3,INTO THE N2,LEFT INTO THE M19 OFF RAMP, LEFT INTO INANDA ROAD, LEFT INTO NEWLANDS WEST DRIVE OR BRIARDALE DRIVE AND CONTINUE ALONG ANY OF THE NEWLANDS WEST ROUTE TO NEWLANDS/WESTRIDGE.

FROM THE TAXI STOP ON FIELD SREET, ALONG FIELD STREET, LEFT INTO LEOPOND STREET, INTO CANONGATE ROAD, INTO THE N3INTO THE N2LEFT INTO THE M19 OFF RAMP LEFT INTO INANDA ROAD, LEFT INTO NEWLANDS WEST DRIVE OR BRIARDALE DRIVE AND CONTINUE ALONG ANY OF THE NEWLANDS WEST ROUTES TO NEWLANDS/WESTRIDGE.

FROM THE TAXI STOP ON FIELD STREET, ALONG FIELD STREET LEFT INTO LEOPOLD STREET, INTO CANONGATE ROAD, INTO N3, INTO N2, LEFT INTO THE M19 OFF – RAMP, LEFT INTO INANDA ROAD, LEFT INTO NEWLANDS WEST DRIVE.

OR BRIARDALE DRIVE AND CONTINUE ALONG ANY OF THE NEWLANDS WEST ROUTES TO NEWLANDS WEST /WESTRIDGE.

FROM THE TAXI STOP ON FIELD STREET, ALONG FIELD STREET INTO ALBERT STREET, INTO UMGENI ROAD INTO NORTH COAST ROAD [INTO UMGENI ROAD (M19), RIGHT INTO THE N2 OFF - RAMP

ONTO NORTH COAST ROAD, RIGHT INTO SEA COW LAKE ROAD, INTO INANDA ROAD AND PROCEED AS IN (1.3)

12.3 2206LA21004R00049137 - NEWLANDS WEST TO DURBAN METRO

PROM REWLANDS WEST (CASTLEHILL AREAMILARINA DRIVE, VIA NEWLANDS WEST PARK REHABILITATION CENTRE(KHULULA HOUSING PROJECT), INTO BRIARDALE DRIVE, ALONG BRIARDALE DRIVE, RIGHT INTO INANDA ROAD, RIGHT INTO THE N2, INTO N3, INTO BEREA ROAD NORTH, INTO OLD DUTCH ROAD, INTO ALICE STREET AND PROCEED TO RANK NO.69 ON ALICE STREET.

12.4

2206LA21004R00049138 - NEWLANDS WEST TO DURBAN METRO
FROM NEWLANDS WEST B5,INTO CASTLEHILL DRIVE, LEFT INTO HILLDALE DRIVE, RIGHT INTO BRIARDALE DRIVE, RIGHT INTO INANDA ROAD, RIGHT
INTO THE N2,ALONG INTO THE N3,ALONG THE N3 INTO BEREA NORTH, INTO OLD DUTCH ROAD, INTO ALICE STREET, AND PROCEED TO RANK NO.69 ON ALICE STREET.



LGKZNG07-2021-MAY REGION: ALL

1)	Application Number: APP0129780	2)	Gazette Number: LGKZNG07-2021-MAY
3)	Applicant: DN MBHELE	4)	Applicant Address:
	ID NO. 6310095963085 Association: MAHLABATHINI-ULUNDI TRANS. ASSOCIATION		PO BOX 111 MAHLABATHINI`
			3865
5)	Existing Licence Holder: NOT APPLICABLE ID NO. NOT APPLICABLE	6)	Existing Licence Holder Address: NOT APPLICABLE
7)	Type of application: NEW OPERATING LICENCE	8)	Operating Licence Number: LKNKZN0130966
9)	Vehicle Type: MINIBUS	10)	1 X 13 (SEATED) + 0 (STANDING)
11)	Region: ZULULAND		
12.1	2206YH2207XJ10051905 - ULUNDI TO EMPANGENI		
	FROM ULUNDI PLAZA TAXI RANK JOIN PRINCESS MAGOGO ROAD AND PI BIYELA STREET TO OK TAXI RANK, OFFLOADING AND LOADING , REJOIN PLAZA TAXI RANK USING THE SAME ROUTE.		
12.2	2206YH2206Y410051906 - ULUNDI TO MELMOTH		
	FROM ULUNDI PLAZA TAXI RANK JOIN PRINCESS MAGOGO ROAD AND PRIMELMOTH, TURN LEFT INTO VICTORIA STREET INTO MELMOTH TAXI RAN		
12.3	2206YH2207J510051907 - ULUNDI TO VRYHEID		
	FROM ULUNDI PLAZA TAXI RANK JOIN PRINCESS MAGOGO ROAD AND PI PROCEED ALONG THE ROAD INTO VRYHEID AND JOIN CHURCH STREET STRETCH CRESCENT STREET DIRECT TO THE RAILWAY STATION TAXI R	INTO VRYI	HEID PLAZA TAXI RANK, OFF-LOÁD AND LOAD. PROCEED TO
12.4	2206YH22076I10051908 - ULUNDI TO NONGOMA		
	FROM ULUNDI PLAZA TAXI RANK JOIN PRINCESS MAGOGO ROAD AND PI TO NONGOMA, OFF-LOAD AND LOAD. RETURN TO ULUNDI PLAZA TAXI R		
12.5	2206YH21004R10051909 - ULUNDI TO DURBAN		
	FROM ULUNDI PLAZA TAXI RANK JOIN PRINCESS MAGOGO ROAD AND JO STRAIGHT INTO N3. PROCEED ALONG N3 UNTIL DURBAN, TURN LEFT INT TURN RIGHT INTO OSBORNE TAXI RANK (DURBAN STATION) OFF-LOAD A ARGYLE STREET (M4) NORTH COAST, TURN LEFT INTO UMHLANGA RIDG BALLITO JUNCTION. RETURN TO ULUNDI PLAZA TAXI RANK USING THE S	O ALICE S ND LOAD, E INTO N2	TREET AND OFF-LOAD, TURN RIGHT UMNGENI ROAD (R102) AND PROCEED WITH STAMFORT HILL ROAD AND TURN RIGHT INTO NORTH OR PROCEED WITH M4 NORTH AND JOIN N2 NORTH AT
12.6	2206YH2209QU10051910 - ULUNDI TO MANDINI		
	FROM ULUNDI PLAZA TAXI RANK JOIN PRINCESS MAGOGO ROAD AND JOGINGINDLOVU, TURN RIGHT INTO MANDINI ROAD AND PROCEED TO MAN SAME ROUTE.		
12.7	2206YH11008Z10051912 - ULUNDI TO JOHANNESBURG		
	FROM ULUNDI PLAZA TAXI RANK JOIN PRINCESS MAGOGO ROAD AND JO PASSING VOLKRUST AND JOIN N3 NORTH AND TURN LEFT INTO VOSLOC EAST TURNING INTO RISSIK STREET PROCEED AND TURN RIGHT INTO E TAXI RANK, OFF-LOAD AND LOAD. RETURN TO ULUNDI PLAZA TAXI RANK	DRUS TAXI DEVILLIERS	RANK, OFFLOAD AND REJOIN N3 NORTH. JOIN M1 NORTH INTO M2 S STREET AND TURN LEFT INTO WANDERERS STREET, PARK CITY
12.8	2206YH2207EP10051913 - ULUNDI TO NKANDLA		
	FROM ULUNDI PLAZA TAXI RANK JOIN PRINCESS MAGOGO ROAD AND JO PROCEED TO NKANDLA TAXI RANK, OFF-LOAD AND LOAD. RETURN TO U		
12.9	2206YH2206YH00051915 - ULUNDI TO NQUTHU VIA BABANANGO		
	FROM ULUNDI PLAZA TAXI RANK JOIN PRINCESS MAGOGO ROAD AND JO TAXI RANK. PROCEED ALONG R68 TO NQUTHU TAXI RANK, OFF-LOAD AT ROUTE.		



**REGION: ALL** 

LGKZNG07-2021-MAY

Applicant: ED NGOBESE ID NO. 6101011799087 3)

Association: MASIHAMBISANE BARA BUFFALO FLATS T.A

**Existing Licence Holder:** NOT APPLICABLE **ID NO.** NOT APPLICABLE 5)

Type of application: NEW OPERATING LICENCE 7)

Vehicle Type: MINIBUS 9)

Region: AMAJUBA 11)

Gazette Number: LGKZNG07-2021-MAY 2)

**Applicant Address:** PO BOX 1930 NEWCASTLE 4) KWAZULU-NATAL 2940

**Existing Licence Holder Address:** NOT APPLICABLE 6)

Operating Licence Number: LGKZN0103000329 8)

1 X 14 (SEATED) + 0 (STANDING) 10)

12.1

2202BQ2202BQ00055680 - MDAKANE TO NEWCASTLE FROM MDAKANE TAXI RANK JOIN ROAD P272, ANNADALE MINE, ROOI POINT FARM, SHARPSTONE LAKE, KALVLAKTE, MBABANE, EMOYENI, NTENDEKA, HAALBOOM, JOIN P296 NINE MILES JOIN P283, CAVAN FARM, KWAMATHUKUZA JOIN N11 VIA EMMASOTSHENI ENTER ALLEN ST, TURN LEFT KIRKLAND STREET, TURN RIGHT VOORTREKKER ST, TURN LEFT TERMINUS ST ENTER APPROVED NEWCASTLE TAXI RANK AND RETURN.

12.2 2202BQ2202BQ00055682 - MDAKANE TO NEWCASTLE.

FROM MDAKANE APPROVED TAXI RANK JOIN P38 ROAD PICK AND DROP KILKEEL, MFUNDWENI, FAIBREEZE JOIN P296 JOKIS, SPRINGBOK, NAAS FARM, KWARAMLAN, MAFAHLAWANE, UBUHLEBOMZINYATHI, TOP RANK P296, 42 COMPLEX OFFLOADING AND LOADING AT ALL POINTS, NINE MILES JOIN P483, CAVAN FARM PICK AND DROP PROCEED TO KWAMATHUKUZA TURN RIGHT ASIPHEPHE DRIVE. ENTER INDUSTRIAL AREA PASS N11 JOIN ALBERT STREET, TURN LEFT KIRKLAND STREET, TURN RIGHT VOORTREKKER ST, TURN LEFT TERMINUS ST ENTER TAXI RANK AND RETURN TO SUTHERLAND ST, TURN LEFT YORK ST OR HOSPITAL ST AND TURN RIGHT ALLEN STREET. RESCTRICTIONS ? NO RESTRICTION TO AND FROM.



**REGION: ALL** 

Gazette Number: LGKZNG07-2021-MAY

LGKZNG07-2021-MAY

1) Application Number: APP0129812

Applicant: PK GABA 3) ID NO. 6611145603088

5)

Association: IMPENDLE TAXI ASSOCIATION

2)

4)

**Applicant Address:** 2101 MAYINGWA ROAD IMBALI UNIT 3

3201

**Existing Licence Holder Address:** NOT APPLICABLE 6)

Type of application: NEW OPERATING LICENCE 7)

**Existing Licence Holder:** NOT APPLICABLE **ID NO.** NOT APPLICABLE

Vehicle Type: MINIBUS TAXI 9)

8) Operating Licence Number: LGKZN0403001992

1 X 9-16 (SEATED) + 0 (STANDING) 10)

Region: UMGUNGUNDLOVU 11)

22068T21004R10051026 - INGUGA TO DURBAN.

FROM SAWONGO, INGUGA LOCATION OPERATE AS PER ROUTE (1) ALL THE WAY TO PIETERMARITZBURG, TURN RIGHT INTO (M50), NEWPORT DRIVE FROM (M70) EDENDALE ROAD, THE PROCEED INTO RING ROAD, PROCEED TO MURRAY ROAD, TURN LEFT INTO CB DOWNES ROAD, TURN RIGHT INTO MARKET ROAD, PROCEED INTO (N3) FREEWAY (EAST BOUND) AND PASS THE FOLLOWING LOCATIONS: ASHBURTON, UMLAAS ROAD, CAMPERDOWN, CATO-RIDGE, PEACE VALLEY, TURN LEFT INTO (M13) FREEWAY, PROCEED TILL PASS POLO PONY, HILLCREST TURN OFF, GILLITS, KLOOF, DROP OFF PASSENGERS ONLY, TURN LEFT INTO (M31) OLD MAIN ROAD IN PINETOWN, DROP OFF PASSENGERS ONLY, TURN RIGHT INTO CROMPTON STREET, TURN LEFT TO REJOIN (M13) FREEWAY TOWARDS EAST THEN PROCEED LEFT INTO (N3) DURBAN, PROCEED, PASS WESTVILLE, PAVILLION, SHERWOOD, TURN LEFT INTO (M13) BEREA ROAD NORTH TO OFF-LOAD ONLY ALONG THE ROUTE, PROCEED INTO (M13), OLD DUTCH ROAD, OFFLOAD PASSENGERS AT ENGEN SERVICE STATION, TURN RIGHT INTO MARKET ROAD, TURN RIGHT INTO SMITH STREET, LEFT INTO SYDNEY ROAD, TURN LEFT INTO MOORE ROAD, TURN LEFT INTO MARKET ROAD, TURN RIGHT INTO SMITH STREET, LEFT INTO SYDNEY ROAD, TURN LEFT INTO MOORE ROAD, TURN LEFT INTO MARKET SOAD, TURN RIGHT INTO SMITH STREET, LEFT INTO

FROM RANK (59B) IN DURBAN, TURN LEFT INTO MOORE ROAD, TURN RIGHT INTO WILLIAMS ROAD, TURN RIGHT INTO MOORE ROAD, TURN RIGHT AND PROCEED INTO WARWICK AVENUE, PASS MARKET AND TURN LEFT INTO CANNONGATE ROAD, PROCEED INTO (N3) FREEWAY (WEST BOUND), PASS MARRIANHILL TOLL PLAZA, FOLLOW FORWARD ROUTE ALL THE WAY BACK TO IMPENDLE TAXI RANK TO INGUGA LOCATION.

12.2 22068T22068T00051034 - COME & SEE TO IMPENDLE

FROM COME & SEE LOCATION, OPERATE ALONG (D1350), TURN RIGHT INTO (P127), THEN OPERATE AS PER ROUTE (34) TO IMPENDLE TAXI RANK.

FROM IMPENDLE TAXI RANK, TURN RIGHT INTO MAFAHLENI STREET, TURN RIGHT INTO (P130), TURN RIGHT INTO (P127), THEN OPERATE AS PER FORWARD ROUTE BACK TO COME AND SEE. (NO RESTRICTION ON FORWARD AND RETURN ROUTE).



LGKZNG07-2021-MAY **REGION: ALL** 

- Application Number: APP0129830 1)
- Applicant: LM MCHUNU 3) ID NO. 6207090485082

Association: CLERMONT AND KWADABEKA TAXI OWNERS ASS.

- Existing Licence Holder: NOT APPLICABLE 5) **ID NO. NOT APPLICABLE**
- Type of application: NEW OPERATING LICENCE 7)
- Vehicle Type: MINIBUS TAXI 9)
- Region: DURBAN WEST 11)

- Gazette Number: LGKZNG07-2021-MAY 2)
- Applicant Address: 4) P.O. BOX 716 CLERNAVILLE 3602
- **Existing Licence Holder Address:** NOT APPLICABLE 6)
  - Operating Licence Number: LGKZN1503000727
- 1 X 9-16 (SEATED) + 0 (STANDING) 10)

#### 12.1 2206PC2206RK00048113 - KWADABEKA KK HOSTEL TO PINETOWN

FROM KK RANK TURN LEFT INTO NORTH ROAD TURN RIGHT INTO 12TH STREET JOIN DINKELMAN ROAD TURN RIGHT INTO SHEPSTONE ROAD TURN RIGHT INTO CROMPTON STREET TURN RIGHT INTO UNION LANE TURN LEFT INTO GLENUGIE ROAD JOIN MOODIE STREET TURN LEFT INTO HILL STREET INTO HILL STREET TAXI RANK AND RETURN WITH HILL STREET TURN LEFT INTO MOODIE STREET JOIN GLENUGIE ROAD TURN RIGHT INTO LAUTH STREET TURN LEFT INTO CROMPTON STREET TURN LEFT INTO SHEPSTONE ROAD TURN RIGHT INTO DUNKELMAN ROAD TURN RIGHT INTO 1ST AVENUE TURN LEFT INTO NORTH ROAD TURN RIGHT INTO AND INTO KK TAXI RANK.

8)

12.2 2206PC2206R400048114 - KWADABEKA KK TO WESTMEAD

FROM KK TAXI RANK TURN LEFT INTO NORTH ROAD, TURN RIGHT INTO 12TH STREET, JOIN DINKELMAN ROAD TURN RIGHT INTO SHEPSTONE ROAD TURN LEFT INTO CROMPTON STREET TURN RIGHT INTO LAUTH STREET TURN LEFT INTO GLENUGIE ROAD TURN RIGHT INTO OLD MAIN ROAD, RICHMOND ROAD TURN RIGHT INTO TRAFFORD STREET JOIN GOODWOOD ROAD TURN LEFT INTO MAHOGANY ROAD TO A DESIGNATED TAXI STOP AND RETURN ALONG THE SAME ROUTE TO KK TAXI RANK. (11) KK TO WESTMEAD / METROFILE FROM KK TAXI RANK TURN LEFT INTO NORTH ROAD TURN RIGHT INTO 12TH STREET JOIN DINKELMAN ROAD TURN RIGHT INTO SHEPSTONE ROAD TURN RIGHT INTO CROMPTON STREET TURN RIGHT INTO LAUGHT STREET TURN LEFT INTO MORD TURN RIGHT INTO OLD MAIN ROAD TURN RIGHT INTO TRAFFORD STREET JOIN HILLCLIMB ROAD TO MONZA ROAD TO A DESIGNATED TAXI STOP AND RETURN ALONG THE SAME ROUTE TO KK TAXI RANK. (111) KK TO WESTMEAD / BAKERYFROM KK TAXI RANK TURN LEFT INTO NORTH ROAD, TURN RIGHT INTO 3D AVENUE JOIN DINKELMAN ROAD TURN RIGHT INTO SHEPSTONE ROAD TURN RIGHT INTO CROMPTON STREET TURN RIGHT INTO LAUGHT ROAD, TURN LEFT INTO GLENUGIE ROAD, TURN RIGHT INTO CLOUR ROAD TURN RIGHT INTO ALEXANDE ROAD, TURN LEFT INTO MALCOM ROAD TURN RIGHT INTO CHEVIR ROAD TURN RIGHT INTO ALEXANDE ROAD, TURN LEFT INTO MALCOM ROAD TURN RIGHT INTO CHEVIR FAME ROUTE TO ALEXANDER ROAD. TURN RIGHT INTO CHEVIR SAME ROUTE TO RESAME ROUTE TO R RIGHT INTO CLARK ROAD TURN LEFT INTO ALEXANDER ROAD TO A DESIGNATED TAXI STOP AND RETURN ALONG THE SAME ROUTE TO KK TAXI

12.3 2206PB2206RK00048116 - CLERMONT TO PINETOWN

FROM CLERMONT TAXI RANK TURN RIGHT INTO CLERMONT ROAD JOIN POSSELT ROAD JOIN SHEPSTONE ROAD, TURN RIGHT INTO CROMPTON STREET, TURN RIGHT INTO UNION LANE, TURN LEFT INTO GLENUGIE ROAD JOIN MOODIE, TURN RIGHT INTO HILL STREET INTO HILL STREET TAXI RANK AND RETURN WITH HILL STREET TURN LEFT INTO MOODIE STREET JOIN GLENUGIE ROAD TURN RIGHT INTO LAUGHT STREET, TURN LEFT INTO CLERMONT ROAD JOIN CLERMONT ROAD TURN RIGHT INTO NORTH TO CLERMONT TAXI RANK.

2206PB2206R400048117 - CLERMONT TO WESTMEAD 12.4

FROM CLERMONT TAXI RANK TURN RIGHT INTO CLERMONT ROAD JOIN POSSELT ROAD SHEPSTONE ROAD, TURN RIGHT INTO CROMPTON STREET TURN RIGHT INTO LAUGHT STREET TURN LEFT INTO GLENUGIE ROAD, TURN LEFT INTO OLD MAIN ROAD, JOIN RICHMOND ROAD, TURN RIGHT INTO TRAFFORD ROAD JOIN GOODWOOD ROAD, TURN LEFT INTO MAHOGANY ROAD A TO A DESIGNATED TAXI STOP AND RETURN ALONG THE SAME ROUTE TO CLERMONT TAXI RANK. (II)CLERMONT TO WESTMEAD/METROCILE AND RETURN FROM CLERMONT TAXI RANK TURN RIGHT INTO CLERMONT ROAD JOIN POSSELT ROAD JOIN SHEPSTONE ROAD TURN RIGHT INTO CROMPTON STREET TURN RIGHT INTO LAUGHT STREET TURN LEFT INTO GLENUGIE ROAD TURN RIGHT INTO OLD MAIN ROAD JOIN RICHMOND ROAD TURN RIGHT INTO TRAFFORD ROAD JOIN HILCLIMB ROAD TO MONZA ROAD TO A DESIGNATED TAXI STOP AND RETURN TO CLERMONT TAXI RANK ALONG THE SAME ROUTE. (III) CLERMONT TO WESTMEAD/BAKERY AND RETURN FROM CLERMONT TAXI RANK TURN RIGHT INTO CLERMONT ROAD JOIN POSSELT ROAD JOIN SHEPSTONE ROAD TURN RIGHT INTO CROMPTON STREET TURN RIGHT INTO CLERMONT ROAD JOIN ROSDELT ROAD JOIN SHEPSTONE ROAD TURN RIGHT INTO COMPTON STREET TURN RIGHT INTO CLERMONT ROAD JOIN RIGHT INTO CLERMONT ROAD JOIN RIGHT INTO CLERMONT ROAD TURN RIGHT INTO CLERMONT TAXI RANK.

12.5 21004R2206RK00048118 - CLERMONT TO DURBAN

FROM CLERMONT TAXI RANK TURN RIGHT INTO CLERMONT ROAD, JOIN POSSELT ROAD, TURN LEFT INTO OTTO VOLEK ROAD JOIN STAPLETON ROAD, TURN RIGHT INTO M13 JOIN N3, WESTERN FREE WAY, TURN RIGHT INTO GREY STREET, TURN LEFT INTO WEST STREET, TURN LEFT INTO ALIWAL STREET, TURN LEFT INTO PINE STREET, TURN RIGHT INTO RUSSELL STREET, TURN LEFT INTO LEOPOLD STREET, JOIN MARKET STREET, UNIVERSITY AVENUE TURN RIGHT INTO RANK NO.231 WARWICK AVENUE AND RETURN WITH WARWICK AVENUE, TURN LEFT INTO CANNONGATE ROAD ONTO N3 OFF RAMP AND USE SAME ROUTE TO CLERMONT TAXI RANK.

12.6 2206PC2206RK00048107 - KWADABEKA TO PINETOWN

FROM KWADABEKA A TAXI RANK, PASSING KK HOSTEL TURN LEFT INTO NORTH ROAD, TURN LEFT INTO 3RD AVENUE, JOINING DINKELMAN ROAD, TURN RIGHT INTO SHEPSTONE ROAD, TURN RIGHT INTO CROMPTON STREET, TURN RIGHT INTO UNION LANE, TURN LEFT INTO GLENUGIE ROAD JOINING MOODIE STREET, TURN LEFT INTO HILL STREET, INTO HILL STREET TAXI RANK AND RETURN WITH HILL STREET, TURN LEFT INTO MOODIE STREET JOIN STREET JOIN GLENUGIE ROAD TURN RIGHT INTO LAUTH STREET, TURN LEFT INTO CROMPTON STREET, TURN LEFT INTO SHEPSTONE ROAD TURN RIGHT INTO DINKELMAN ROAD TURN LEFT INTO NORTH ROAD, AND PROCEED TO KWA-DABEKA "A" TAXI RANK.

12.7 2206PC21004R00048108 - KWADABEKA TO DURBAN

FROM KWADABEKA A TAXI RANK, PASSING KK HOSTEL TURN LEFT INTO NORTH ROAD, TURN RIGHT INTO 3RD AVENUE JOIN DINKELMAN ROAD, JOINING OTTO VOLEK ROAD, JOIN STAPLETON ROAD, JOIN M13, JOIN N3 TURN RIGHT INTO WESTERN FREEWAY, TURN RIGHT INTO GREY STREET TURN LEFT INTO WEST STREET, TURN LEFT INTO ALIWAL STREET, TURN LEFT INTO PINE STREET, TURN RIGHT INTO RUSSEL STREET, TURN LEFT INTO LEOPOLD STREET, TO CITY MARKET, UNIVERSITY AVENUE TURN RIGHT INTO RANK NO. 231 WARWICK AVENUE AND RETURN WITH WARWICK AVENUE TURN LEFT INTO CANNONIGATE ROAD ALONG N3 OFF RAMP AND USING THE SAME ROUTE IN THE OPPOSITE DIRECTION AND PROCEED TO KWA-DABEKA "A" TAXI RANK.

12.8 2206PC2206RK00048110 - KWADABEKA TO PINETOWN

> FROM KWA-DABEKA D TAXI RANK. PASSING KWA-DABEKA CLINIC TURN RIGHT INTO NORTH ROAD. TURN RIGHT INTO 3RD AVENUE JOIN DINKELMAN FROM KWA-DABERA D TA'A RAINA. TA'SSING AWA-DABERA CLINIC TURN RIGHT INTO NORTH ROUD, TURN RIGHT INTO SHE PAYENG SUID DIRNELIMAL ROAD, TURN RIGHT INTO HILD STREET, TURN RIGHT INTO HILD STREET INTO GLENUGIE ROAD JOIN MOODIE STREET, TURN RIGHT INTO HILL STREET, TURN DEFT INTO MOODIE STREET, JOIN GLENUGIE ROAD, TURN RIGHT INTO LAUTH STREET, TURN LEFT INTO STREET, TURN STREET, TURN LEFT INTO STREET, TURN STREET, TURN STREET, TURN LEFT INTO STREET, TURN STREET, TURN STREET, TURN LEFT INTO STREET, TURN STREE



**REGION: ALL** 

LGKZNG07-2021-MAY

12.9 2206PC21004R00048111 - KWADABEKA D TO DURBAN

> FROM KWA-DABEKA D TAXI RANK, PASSING KWA-DABEKA CLINIC TURN RIGHT INTO NORTH ROAD TURN RIGHT INTO 3RD AVENUE JOIN DINKELMAN ROAD, JOIN OTTO VOLEK ROAD JOIN STAPLETON ROAD, TURN LEFT TO M13 JOIN WESTERN FREE WAY, TURN RIGHT INTO GREY STREET TURN LEFT INTO LEOPOLD STREET TURN LEFT INTO ALIWAL STREET TURN LEFT INTO PINE STREET, TURN RIGHT INTO RUSSEL STREET TURN LEFT INTO LEOPOLD STREET TURN RIGHT INTO CONTROL STREET TURN RIGHT INTO CONTROL STREET TURN WITH WARWICK AVENUE AND RETURN WITH WARWICK AVENUE TURN LEFT INTO CANNONGATE ROAD ALONG N3 OFF RAMP AND USING THE SAME ROUTE IN THE OPPOSITE DIRECTION AND PROCEED TO KWA-DABEKA "D" TAXI RANK.

12.10 2206PC21004R00048112 - KWADABEKA KK HOSTEL TO DURBAN

FROM KK TAXI RANK TURN LEFT INTO NORTH ROAD TURN RIGHT INTO 12TH STREET JOIN DINKELMAN ROAD OTTO VOLEK ROAD JOIN STAPLETON ROAD TURN RIGHT INTO M13 JOIN N3 TURN RIGHT INTO WESTERN FREEWAY, TURN RIGHT INTO GREY STREET TURN LEFT INTO WEST STREET TURN LEFT INTO LEOPOLD STREET, TURN LEFT INTO ALIWAY STREET TURN LEFT INTO PINE STREET, TURN RIGHT INTO RUSSEL STREET, TURN LEFT INTO LEOPOLD STREET, TO CITY MARKET, UNIVERSITY AVENUE TURN RIGHT INTO RANK NO.231/ WARWICK AVENUE AND RETURN AND RETURN WITH WARWICK AVENUE TURNING LEFT INTO CANNONGATE ROAD ALONG N3 OFF RAMP AND USING THE SAME ROUTE PROCEEDING TO KK HOSTEL TAXI RANK.

12.11 2206PB21004R00048115 - CLERMONT TO DURBAN

> FROM CLERMONT TAXI RANK TURN RIGHT INTO CLERMONT ROAD TURN LEFT INTO OTTO VOLEK ROAD JOIN STAPLETON ROAD, TURN RIGHT INTO M13 JOIN N3, WESTERN FREE WAY TURN RIGHT INTO GREY STREET TURN LEFT INTO MEST STREET TURN LEFT INTO ALIWAL STREET TURN LEFT INTO LEFT INTO MESTREET, TURN RIGHT INTO RUSSEL STREET, TURN LEFT INTO LEPOPOLD, JOIN MARKET STREET, UNIVERSITY AVENUE TURN RIGHT INTO RANK NO. 231 WARWICK AVENUE AND RETURN WITH WARWICK AVENUE TURN LEFT INTO CANNONGATE ROAD INTO N3 OFF RAMP AND USE SAME ROUTE TO CLERMONT TAXI RANK

12.12

21004R2206P900048121 - CONDITIONS
GENERAL CONDITIONS APPLICABLE TO ALL ROUTES:
1).PASSENGERS MAY BE PICKED UP AND/OR SET DOWN ONLY AT DESIGNATED TAXI RANKS OR TAXI STOPS, WHICH SHALL EXCLUDE BUS STOPS.
2) ON THE INBOUND TRIP TO DURBAN, NO PASSENGERS MAY BE PICKED UPEN ROUTE FROM ENTERING THE N3, UNTIL REACHING UNIVERSITY
AVENUE TAXI RANK NO. 231

3) ON THE TRIP TO MOLWENI WYEBANK, NO PASSENGERS MAY BE SET DOWN UNTIL REACHING M13.

4) ENTRY OR RANKING ON PRIVATE PROPERTY IS NOT PERMITTED WITHOUT THE WRITTEN PERMISSION OF THE LANDLORD, A COPY OF WHICH MUST BE SUPPLIED TO THE BOARD.

5) WITHOUT HAVING ENTERED INTO AN AGREEMENT WITH OTHER OPERATORS ON A COMMON ROUTE, AS CONTEMPLATED BY SECTION 88(2) OF

5) WITHOUT HAVING ENTERED INTO AN AGREEMENT WITH OTHER OPERATORS ON A COMMON ROUTE, AS CONTEMPLATED BY SECTION 88(2) OF ACT 2000, THE PICKING UP OR SETTING OF PASSENGERS ON SUCH AGREEMENT MUST BE SUPPLIED TO THE BOARD.

6) AT RANKS, WHETHER ON-STREET OR OFF-STREET, ONLY THE TAXIS THAT CAN BE ACCOMADATED IN THE DEMARCATED AREA MAY OCCUPY THE RANK. EXCESS VEHICLES MUST HOLD ELSEWHERE.

7) PRANK PERMITS OR LETTERS OF AUTHORITY MUST BE PRODUCED IN RESPECT OF ALL RANKS IN MUNICIPAL AREAS, IN PARTICULAR MAJOR TOWNS AND CITIES AND IN PARTICULAR INTER-PROVINCIAL DESTINATIONS.

8) THE ALLOCATION OF ANY ROUTE OR PORTION OF ROUTE IS SUBJECT TO THE CONDITION THAT IT HAS BEEN APPROVED AND ALLOCATED IN GOOD FAITH AND THAT SUCH ROUTE WILL BE INVALID SHOULD IT TRANSPIRE THAT THE ROUTE OR PORTION THERE OF WILL, OR HAS CAUSED CONFLICT DUE TO IT HAVING BEEN APPROVED BASED ON INCORRECT OR FALSE INFORMATION SUPPLIED TO THE BOARD OR AS RESULT OF AN ERROR. IN SUCH INSTANCE THE OPERATING LICENCE MUST BE RETURNED TO THE BOARD FOR CORRECTION.

9) THE VEHICLE MUST BE COVERED BY MOTOR VEHICLE INSURANCE AS WELL AS PERSONAL LIABILITY INSURANCE 12.13 2206PC2206LS00050241 - KWADABEKA D TO DURBAN

FROM KWADABEKA D TAXI RANK, PASSING KWADABEKA CLINIC TURN RIGHT INTO NORTH ROAD, TURN RIGHT INTO 3RD AVENUE, JOIN DINKLEMAN ROAD, JOIN OTTO VOLEK ROAD, JOIN STAPLETON ROAD, TURN LEFT TO M13, JOIN N3, WESTERN FREE WAY, TURN RIGHT INTO GREY STREET, TURN LEFT INTO WEST STREET, TURN LEFT INTO ALIWAL STREET, TURN LEFT INTO PINE STREET, TURN RIGHT INTO RUSSEL STREET, TURN LEFT INTO LEOPOLD STREET, TURN RIGHT INTO CITY MARKET, UNIVERSITY AVENUE, TURN RIGHT INTO RANK NO. 231 WARWICK AVENUE AND RETURN WITH WARWICK AVENUE, TURN LEFT INTO CANNONGATE ROAD ALONG N3 OFF RAMP AND USING THE SAME ROUTE IN THE OPPOSITE DIRECTION AND PROCEED TO KWADABEKA D TAXI RANK.

12.14 2206PC2206LS00050243 - KK HOSTEL TO DURBAN

> FROM KK TAXI RANK TURN LEFT INTO NORTH ROAD, TURN RIGHT INTO 12TH STREET JOIN DINKELMAN ROAD JOIN OTTO VOLEK ROAD, JOIN STAPLETON ROAD, TURN RIGHT INTO M13 JOIN N3, TURN RIGHT INTO WESTERN FREEWAY, TURN RIGHT INTO GREY STREET, TURN LEFT INTO WEST STREET, TURN LEFT INTO AILWAL STREET, TURN LEFT INTO PINE STREET, TURN RIGHT INTO RUSSEL STREET, TURN LEFT INTO LEOPOLD STREET, TO CITY MARKET, UNIVERSITY AVENUE, TURN RIGHT INTO RANK NO. 231/ WARWICK AVENUE AND RETURN WITH WARWICK AVENUE TURNING LEFT INTO CANNONGATE ROAD ALONG N3 OFF RAMP AND USING THE SAME ROUTE PROCEEDING TO KK HOSTEL TAXI RANK.

12.15 2206PC2206RK00050246 - KK HOSTEL TO PINETOWN

FROM KK RANK TURN LEFT INTO NORTH ROAD, TURN RIGHT INTO 12TH STREET, JOIN DINKELMAN ROAD, TURN RIGHT INTO SHEPSTONE ROAD, TURN RIGHT INTO CROMPTON STREET, TURN RIGHT INTO UNION LANE, TURN LEFT INTO GLENUGIE ROAD, JOIN MOODIE STREET, TURN LEFT INTO HILL STREET TAXI RANK AND RETURN WITH HILL STREET, TURN LEFT INTO MOODIE STREET, JOIN GLENUGIE ROAD, TURN RIGHT INTO LATT STREET, TURN LEFT INTO STREET, TURN LEFT IN

12.16 2206LS2206RK00050252 - DURBAN TO PINETOWN

FROM RANK NO. 231 TAKING CANNONGATE ROAD OFF-RAMP, JOIN N3, TO JOIN M13 TO JOIN UNDERWOOD ROAD TURN INTO CAVERSHAME TURN LEFT INTO RAILWAY STREET TURN LEFT INTO HILL STREET AND INTO HILL STREET TAXI RANK AND RETURN ALONG THE SAME ROUTE IN REVERSE

12.17 2206LS2206P900050254 - DURBAN TO WESTVILLE PRISON

> FROM UNIVERSITY AVENUE TAXI RANK INTO WARWICK AVENUE, LEFT INTO CANNONGATE ROAD, INTO WESTERN FREEWAY (N3) LEFT INTO OFF-RAMP TO SPINE ROAD ALONG SPINE ROAD, RIGHT INTO SPINE ROAD EXT. LEADING TO THE WESTVILLE PRISON. FROM WESTVILLE PRISON TURN LEFT INTO SPINE ROAD, TURN TO N3, JOIN WESTERN FREE WAY, TURN RIGHT TO MARKET STREET, UNIVERSITY AVENUE TURN RIGHT TO RANK NO.231 WARWICK AVENUE.

12.18 2206PC21004R00048109 - KWADABEKA A TO DURBAN

> FROM KWADABEKA A TAXI RANK, PASSING KK HOSTEL TURN LEFT INTO NORTH ROAD, TURN RIGHT INTO 3RD AVENUE JOIN DINKELMAN ROAD, JOINING OTTO VOLEK ROAD, JOIN STAPLETON ROAD, JOIN M13, JOIN N3 TURN RIGHT INTO WESTERN FREEWAY, TURN RIGHT INTO GREY STREET TURN LEFT INTO WEST STREET, TURN LEFT INTO ALIWAL STREET, TURN LEFT INTO PINE STREET, TURN RIGHT INTO RUSSEL STREET, TURN LEFT INTO PLOPOLD STREET, TO CITY MARKET, UNIVERSITY AVENUE TURN RIGHT INTO RANK NO. 231 WARWICK AVENUE AND RETURN WITH WARWICK AVENUE AND RETURN WITH WARWICK AVENUE AND RETURN WITH WARWICK AVENUE TURN LEFT INTO CANNONGATE ROAD ALONG N3 OFF RAMP AND USING THE SAME ROUTE IN THE OPPOSITE DIRECTION AND PROCEED TO KWA-DABEKA "A" TAXI RANK.



LGKZNG07-2021-MAY REGION: ALL

### 12.19 21004R2206RK00048119 - CLERMONT TO PINETOWN

FROM CLERMONT TAXI RANK TURN RIGHT INTO CLERMONT ROAD JOIN POSSELT ROAD JOIN SHEPSTONE ROAD, TURN RIGHT INTO CROMPTON STREET, TURN RIGHT INTO UNION LANE, TURN LEFT INTO GLENUGIE ROAD JOIN MOODIE STREET, TURN RIGHT INTO HILL STREET INTO HILL STREET TAXI RANK.

#### RETURN

FROM HILL STREET TURN LEFT INTO MOODIE STREET JOIN GLENUGIE ROAD, TURN RIGHT INTO LAUTH STREET, TURN LEFT INTO CROMPTON STREET, TURN LEFT INTO SHEPSTONE ROAD JOIN POSSELT ROAD JOIN CLERMONT ROAD TURN RIGHT INTO NORTH ROAD TO CLERMONT TAXI RANK.

### 12.20 21004R2206P900048120 - CLERMONT TO WESTMEAD

FROM CLERMONT TAXI RANK TURN INTO CLERMONT ROAD JOIN POSSELT ROAD JOIN SHEPSTONE ROAD, TURN RIGHT INTO CROMPTON STREET, TURN RIGHT INTO LAUGHT STREET, TURN LEFT INTO GLENUGIE ROAD, TURN LEFT INTO OLD MAIN ROAD, JOIN RICHMOND ROAD, TURN RIGHT INTO TRAFFORD ROAD JOIN GOODWOOD ROAD, TURN LEFT INTO MAHOGANY ROAD A TO A DESIGNATED TAXI STOP AND RETURN ALONG THE SAME ROUTE TO CLERMONT TAXI RANK.

FROM CLERMONT TAXI RANK TURN RIGHT INTO CLERMONT ROAD JOIN POSSELT ROAD JOIN SHEPSTONE ROAD, TURN RIGHT INTO CROMPTON STREET, TURN RIGHT INTO LAUTH STREET, TURN LEFT INTO GLENUGIE ROAD, TURN RIGHT INTO OLD MAIN ROAD JOIN RICHMOND ROAD, TURN RIGHT INTO TRAFFORD ROAD JOIN HILLCLIMB ROAD TO MONZA TO A DESIGNATED TAXI STOP AND RETURN TO CLERMONT TAXI RANK ALONG THE SAME ROUTE.

FROM CLERMONT TAXI RANK TURN RIGHT INTO CLERMONT ROAD JOIN POSSELT ROAD SHEPSTONE ROAD, TURN RIGHT INTO CROMPTON STREET, TURN RIGHT INTO LAUTH STREET, TURN LEFT INTO GLENUGIE ROAD TURN RIGHT INTO OLD MAIN ROAD JOIN RICHMOND ROAD, TURN RIGHT INTO ALEXANDER ROAD, TURN LEFT TO MALCOLM ROAD, TURN RIGHT INTO CLARK ROAD, TURN LEFT INTO ALEXANDER ROAD TO A DESIGNATED TAXI STOP AND RETURN ALONG THE SAME ROUTE TO CLERMONT TAXI RANK.

### 12.21 2206PC2206RK00050236 - KWADABEKA A TO PINETOWN

FROM KWADABEKA A TAXI RANK, PASSING KK HOSTEL TURN LEFT INTO NORTH ROAD, TURN LEFT INTO 3RD AVENUE JOINING DINKELMAN ROAD, TURN RIGHT INTO SHEPSTONE ROAD, TURN RIGHT INTO WIND LANE, TURN LEFT INTO GLENUGIE ROAD JOINING MOODIE STREET, TURN LEFT INTO HILL STREET, INTO HILL STREET TAXI RANK AND RETURN WITH HILL STREET, TURN LEFT INTO MOODIE STREET JOIN GLENUGIE ROAD TURN RIGHT INTO LAUTH STREET, TURN LEFT INTO CROMPTON STREET, TURN LEFT INTO SHEPSTONE ROAD TURN RIGHT INTO DINKELMAN ROAD TURN LEFT INTO NORTH ROAD, AND PROCEED TO KWA-DABEKA A TAXI RANK.

### 12.22 2206PC2206RK00050238 - KWADABEKA D TO PINETOWN

FROM KWA DABEKA, D TAXI RANK, PASSING KWA- DABEKA CLINIC TURN RIGHT INTO NORTH ROAD, TURN RIGHT INTO 3RD AVENUE JOIN DINKELMAN ROAD, TURN RIGHT INTO SHEPSTONE ROAD, TURN RIGHT INTO SHEPSTONE ROAD, TURN RIGHT INTO GLENUGIE ROAD JOIN MOODIE STREET, TURN RIGHT INTO HILL STREET, INTO HILL STREET, TURN BIGHT INTO MOODIE STREET, TURN RIGHT INTO LAUTH STREET, TURN LEFT INTO SHEPSTONE ROAD, TURN RIGHT INTO LAUTH STREET, TURN LEFT INTO CROMPTON STREET, TURN LEFT INTO SHEPSTONE ROAD, TURN RIGHT INTO DINKELMAN ROAD, TURN LEFT INTO 1ST AVENUE, LEFT INTO NORTH ROAD AND PROCEED TO KWA DABEKA "D" TAXI RANK.

### 12.23 2206PC2206RK00050247 - KK HOSTEL TO WESTMEAD

FROM KK TAXI RANK TURN LEFT INTO NORTH ROAD, TURN RIGHT INTO 12TH STREET, JOIN DINKELMAN ROAD, TURN RIGHT INTO SHEPSTONE ROAD, TURN LEFT INTO CROMPTON STREET, TURN RIGHT INTO LAUTH STREET, TURN LEFT INTO GLENUGIE ROAD, TURN RIGHT INTO OLD MAIN ROAD, RICHMOND ROAD, TURN RIGHT INTO THAFFORD STREET, JOIN GOODWOOD ROAD, TURN LEFT INTO MAHOGANY ROAD TO A DESIGNATED TAXI STOP AND RETURN ALONG THE SAME ROUTE TO KK TAXI RANK.

FROM KK TAXI RANK TURN LEFT INTO NORTH ROAD, TURN RIGHT INTO 12TH STREET JOIN DINKELMAN ROAD, TURN RIGHT INTO SHEPSTONE ROAD, TURN RIGHT INTO CROMPTON STREET, TURN RIGHT INTO LAUGHT STREET, TURN LEFT INTO GLENUGIE ROAD, TURN RIGHT INTO OLD MAIN ROAD, RICHMOND ROAD, TURN RIGHT INTO TRAFFORD STREET JOIN HILLCLIMB ROAD, TO MONZA ROAD TO A DESIGNATED TAXI STOP, AND RETURN ALONG THE SAME ROUTE TO KK TAXI RANK.

FROM KK TAXI RANK TURN LEFT INTO NORTH ROAD, TURN RIGHT INTO 3RD AVENUE JOIN DINKELMAN
ROAD, TURN RIGHT INTO SHEPSTONE ROAD, TURN RIGHT INTO CROMPTON STREET, TURN RIGHT INTO LAUGHT ROAD, TURN LEFT INTO GLENUGIE
ROAD, TURN RIGHT INTO OLD MAIN ROAD, RICHMOND ROAD, TURN RIGHT INTO ALEXANDER ROAD, TURN LEFT INTO MALCOM ROAD, TURN RIGHT
INTO CIRCUIT ROAD, TURN RIGHT INTO CLARK ROAD, TURN LEFT UNTO ALEXANDER ROAD TO A DESIGNATED TAXI STOP, AND RETURN ALONG THE
SAME ROUTE TO KK TAXI RANK.



**REGION: ALL** 

LGKZNG07-2021-MAY

1) Application Number: APP0129831

Applicant: LM MCHUNU ID NO. 6207090485082

3)

Association: CLERMONT AND KWADABEKA TAXI OWNERS ASS.

5) Existing Licence Holder: NOT APPLICABLE ID NO. NOT APPLICABLE

7) Type of application: NEW OPERATING LICENCE

9) Vehicle Type: MINIBUS TAXI

11) Region: DURBAN WEST

2) Gazette Number: LGKZNG07-2021-MAY

4) Applicant Address: P.O. BOX 716 CLERNAVILLE 3602

6) Existing Licence Holder Address: NOT APPLICABLE

8) Operating Licence Number: LGKZN1503000728

10) 1 X 9-16 (SEATED) + 0 (STANDING)

12.1 2206PC2206RK00048113 - KWADABEKA KK HOSTEL TO PINETOWN

FROM KK RANK TURN LEFT INTO NORTH ROAD TURN RIGHT INTO 12TH STREET JOIN DINKELMAN ROAD TURN RIGHT INTO SHEPSTONE ROAD TURN RIGHT INTO CROMPTON STREET TURN RIGHT INTO UNION LANE TURN LEFT INTO GLENUGIE ROAD JOIN MOODIE STREET TURN LEFT INTO HILL STREET INTO HILL STREET TAXI RANK AND RETURN WITH HILL STREET TURN LEFT INTO MOODIE STREET JOIN GLENUGIE ROAD TURN RIGHT INTO LAUTH STREET TURN LEFT INTO CROMPTON STREET TURN LEFT INTO SHEPSTONE ROAD TURN RIGHT INTO DUNKELMAN ROAD TURN RIGHT INTO 1ST AVENUE TURN LEFT INTO NORTH ROAD TURN RIGHT INTO AND INTO KK TAXI RANK.

12.2 2206PC2206R400048114 - KWADABEKA KK TO WESTMEAD

FROM KK TAXI RANK TURN LEFT INTO NORTH ROAD, TURN RIGHT INTO 12TH STREET, JOIN DINKELMAN ROAD TURN RIGHT INTO SHEPSTONE ROAD TURN LEFT INTO CROMPTON STREET TURN RIGHT INTO LAUTH STREET TURN LEFT INTO GLENUGIE ROAD TURN RIGHT INTO OLD MAIN ROAD, RICHMOND ROAD TURN RIGHT INTO TRAFFORD STREET JOIN GOODWOOD ROAD TURN LEFT INTO MAHOGANY ROAD TO A DESIGNATED TAXI STOP AND RETURN ALONG THE SAME ROUTE TO KK TAXI RANK. (11) KK TO WESTMEAD / METROFILE FROM KK TAXI RANK HURN LEFT INTO NORTH ROAD TURN RIGHT INTO 12TH STREET JOIN DINKELMAN ROAD TURN RIGHT INTO SHEPSTONE ROAD TURN RIGHT INTO CROMPTON STREET TURN RIGHT INTO LAUGHT STREET TURN LEFT INTO GLENUGIE ROAD TURN RIGHT INTO LOW MAIN ROAD RICHMOND ROAD TURN RIGHT INTO TRAFFORD STREET JOIN HILLCIMB ROAD TO MONZA ROAD TO A DESIGNATED TAXI STOP AND RETURN ALONG THE SAME ROUTE TO KK TAXI RANK, (111) KK TO WESTMEAD / BAKERYFROM KK TAXI RANK TURN LEFT INTO NORTH ROAD, TURN RIGHT INTO 3RD AVENUE JOIN DINKELMAN ROAD TURN RIGHT INTO SHEPSTONE ROAD TURN RIGHT INTO CROMPTON STREET TURN RIGHT INTO LAUGHT ROAD, TURN LEFT INTO GLENUGIE ROAD, TURN RIGHT INTO OLD MAIN ROAD RICHMOND ROAD TURN RIGHT INTO ALEXANDE ROAD, TURN LEFT INTO MALCOM ROAD TURN RIGHT INTO CIRCUIT ROAD TURN RIGHT INTO CLARK ROAD TURN RIGHT INTO ALEXANDER ROAD TURN LEFT INTO CLARK ROAD TURN RIGHT INTO ALEXANDER ROAD TURN LEFT INTO CLARK ROAD TURN RIGHT INTO ALEXANDER ROAD TURN LEFT INTO CLARK ROAD TURN RIGHT INTO ALEXANDER ROAD TURN LEFT INTO ALEXANDER ROAD TURN RIGHT INTO CIRCUIT ROAD TURN RIGHT INTO CLARK ROAD TURN LEFT INTO ALEXANDER ROAD TURN RIGHT INTO CLARK ROAD TURN RIGHT INTO ALEXANDER ROAD TO A DESIGNATED TAXI STOP AND RETURN ALONG THE SAME ROUTE TO KK TAXI DANN

12.3 2206PB2206RK00048116 - CLERMONT TO PINETOWN

FROM CLERMONT TAXI RANK TURN RIGHT INTO CLERMONT ROAD JOIN POSSELT ROAD JOIN SHEPSTONE ROAD, TURN RIGHT INTO CROMPTON STREET, TURN RIGHT INTO UNION LANE, TURN LEFT INTO GLENUGIE ROAD JOIN MOODIE, TURN RIGHT INTO HILL STREET INTO HILL STREET TAXI RANK AND RETURN WITH HILL STREET TURN LEFT INTO MOODIE STREET JOIN GLENUGIE ROAD TURN RIGHT INTO LAUGHT STREET, TURN LEFT INTO CLERMONT ROAD JOIN CLERMONT ROAD TURN RIGHT INTO NORTH TO CLERMONT ROAD JOIN CLERMONT ROAD TURN RIGHT INTO NORTH TO CLERMONT TAXI RANK.

12.4 2206PB2206R400048117 - CLERMONT TO WESTMEAD

FROM CLERMONT TAXI RANK TURN RIGHT INTO CLERMONT ROAD JOIN POSSELT ROAD SHEPSTONE ROAD, TURN RIGHT INTO CROMPTON STREET TURN RIGHT INTO LAUGHT STREET TURN LEFT INTO GLENUGIE ROAD, TURN LEFT INTO OLD MAIN ROAD, JOIN RICHMOND ROAD, TURN RIGHT INTO TRAFFORD ROAD JOIN GOODWOOD ROAD, TURN LEFT INTO MAHOGANY ROAD A TO A DESIGNATED TAXI STOP AND RETURN ALONG THE SAME ROUTE TO CLERMONT TAXI RANK. (II)CLERMONT TO WESTMEAD/METROCILE AND RETURN FROM CLERMONT TAXI RANK TURN RIGHT INTO CLERMONT ROAD JOIN POSSELT ROAD JOIN SHEPSTONE ROAD TURN RIGHT INTO CROMPTON STREET TURN RIGHT INTO LAUGHT STREET TURN LEFT INTO GLENUGIE ROAD TURN RIGHT INTO OLD MAIN ROAD JOIN RICHMOND ROAD TURN RIGHT INTO TRAFFORD ROAD JOIN HILCLIMB ROAD TO MONZA ROAD TO A DESIGNATED TAXI STOP AND RETURN TO CLERMONT TAXI RANK ALONG THE SAME ROUTE. (III) CLERMONT TO WESTMEAD/BAKERY AND RETURN FROM CLERMONT TAXI RANK TURN RIGHT INTO CLERMONT ROAD JOIN POSSELT ROAD JOIN SHEPSTONE ROAD TURN RIGHT INTO CROMPTON STREET TURN RIGHT INTO CLERMONT ROAD JOIN ROSDELT ROAD JOIN SHEPSTONE ROAD TURN RIGHT INTO CROMPTON STREET TURN RIGHT INTO CLERMONT ROAD TURN RIGHT INTO CLERMONT ROAD JOIN RIGHT INTO CLERMONT ROAD TURN RIGHT INTO CLERMONT TAXI RANK.

12.5 21004R2206RK00048118 - CLERMONT TO DURBAN

FROM CLERMONT TAXI RANK TURN RIGHT INTO CLERMONT ROAD, JOIN POSSELT ROAD, TURN LEFT INTO OTTO VOLEK ROAD JOIN STAPLETON ROAD, TURN RIGHT INTO M13 JOIN N3, WESTERN FREE WAY, TURN RIGHT INTO GREY STREET, TURN LEFT INTO WEST STREET, TURN LEFT INTO ALIWAL STREET, TURN LEFT INTO PINE STREET, TURN RIGHT INTO RUSSELL STREET, TURN LEFT INTO LEOPOLD STREET, JOIN MARKET STREET, UNIVERSITY AVENUE TURN RIGHT INTO RANK NO.231 WARPWICK AVENUE AND RETURN WITH WARRWICK AVENUE, TURN LEFT INTO CANNONGATE ROAD ONTO N3 OFF RAMP AND USE SAME ROUTE TO CLERMONT TAXI RANK.

12.6 2206PC2206RK00048107 - KWADABEKA TO PINETOWN

FROM KWADABEKA A TAXI RANK, PASSING KK HOSTEL TURN LEFT INTO NORTH ROAD, TURN LEFT INTO 3RD AVENUE, JOINING DINKELMAN ROAD, TURN RIGHT INTO SHEPSTONE ROAD, TURN RIGHT INTO CROMPTON STREET, TURN RIGHT INTO UNION LANE, TURN LEFT INTO GLENUGIE ROAD JOINING MOODIE STREET, TURN LEFT INTO HILL STREET, INTO HILL STREET TAXI RANK AND RETURN WITH HILL STREET, TURN LEFT INTO MOODIE STREET JOIN STREET JOIN GLENUGIE ROAD TURN RIGHT INTO LAUTH STREET, TURN LEFT INTO CROMPTON STREET, TURN LEFT INTO SHEPSTONE ROAD TURN RIGHT INTO DINKELMAN ROAD TURN LEFT INTO NORTH ROAD, AND PROCEED TO KWA-DABEKA "A" TAXI RANK.

12.7 2206PC21004R00048108 - KWADABEKA TO DURBAN

FROM KWADABEKA A TAXI RANK, PASSING KK HOSTEL TURN LEFT INTO NORTH ROAD, TURN RIGHT INTO 3RD AVENUE JOIN DINKELMAN ROAD, JOINING OTTO VOLEK ROAD, JOIN STAPLETON ROAD, JOIN M13, JOIN N3 TURN RIGHT INTO WESTERN FREEWAY, TURN RIGHT INTO GREY STREET TURN LEFT INTO WEST STREET, TURN LEFT INTO ALIWAL STREET, TURN LEFT INTO PINE STREET, TURN RIGHT INTO RUSSEL STREET, TURN LEFT INTO LEOPOLD STREET, TO CITY MARKET, UNIVERSITY AVENUE TURN RIGHT INTO RANK NO. 231 WARWICK AVENUE AND RETURN WITH WARWICK AVENUE TURN LEFT INTO CANNONINGATE ROAD ALONG N3 OFF RAMP AND USING THE SAME ROUTE IN THE OPPOSITE DIRECTION AND PROCEED TO KWA-DABEKA "A" TAXI RANK.

12.8 2206PC2206RK00048110 - KWADABEKA TO PINETOWN

FROM KWA-DABEKA D TAXI RANK. PASSING KWA-DABEKA CLINIC TURN RIGHT INTO NORTH ROAD, TURN RIGHT INTO 3RD AVENUE JOIN DINKELMAN ROAD, TURN RIGHT INTO SHEPSTONE ROAD, TURN RIGHT INTO SHEPSTONE ROAD, TURN RIGHT INTO HILL STREET, TURN RIGHT INTO HILL STREET, TURN RIGHT INTO HILL STREET, TURN LEFT INTO MOODIE STREET JOIN GLENUGIE ROAD, TURN RIGHT INTO LAUTH STREET, TURN LEFT INTO SHEPTONE ROAD, TURN RIGHT INTO LAUTH STREET, TURN LEFT INTO CROMPTON STREET, TURN LEFT INTO SHEPTONE ROAD, TURN RIGHT INTO SHEPTONE ROAD, TURN LEFT INTO SHEPTONE ROAD, TURN RIGHT ROAD, TURN RIGHT ROAD, TURN RIGHT ROAD, TUR



**REGION: ALL** 

LGKZNG07-2021-MAY

12.9 2206PC21004R00048111 - KWADABEKA D TO DURBAN

> FROM KWA-DABEKA D TAXI RANK, PASSING KWA-DABEKA CLINIC TURN RIGHT INTO NORTH ROAD TURN RIGHT INTO 3RD AVENUE JOIN DINKELMAN ROAD, JOIN OTTO VOLEK ROAD JOIN STAPLETON ROAD, TURN LEFT TO M13 JOIN WESTERN FREE WAY, TURN RIGHT INTO GREY STREET TURN LEFT INTO LEOPOLD STREET TURN LEFT INTO ALIWAL STREET TURN LEFT INTO PINE STREET, TURN RIGHT INTO RUSSEL STREET TURN LEFT INTO LEOPOLD STREET TURN RIGHT INTO CONTROL STREET TURN RIGHT INTO CONTROL STREET TURN WITH WARWICK AVENUE AND RETURN WITH WARWICK AVENUE TURN LEFT INTO CANNONGATE ROAD ALONG N3 OFF RAMP AND USING THE SAME ROUTE IN THE OPPOSITE DIRECTION AND PROCEED TO KWA-DABEKA "D" TAXI RANK.

12.10 2206PC21004R00048112 - KWADABEKA KK HOSTEL TO DURBAN

FROM KK TAXI RANK TURN LEFT INTO NORTH ROAD TURN RIGHT INTO 12TH STREET JOIN DINKELMAN ROAD OTTO VOLEK ROAD JOIN STAPLETON ROAD TURN RIGHT INTO M13 JOIN N3 TURN RIGHT INTO WESTERN FREEWAY, TURN RIGHT INTO GREY STREET TURN LEFT INTO WEST STREET TURN LEFT INTO LEOPOLD STREET, TURN LEFT INTO ALIWAY STREET TURN LEFT INTO PINE STREET, TURN RIGHT INTO RUSSEL STREET, TURN LEFT INTO LEOPOLD STREET, TO CITY MARKET, UNIVERSITY AVENUE TURN RIGHT INTO RANK NO.231/ WARWICK AVENUE AND RETURN AND RETURN WITH WARWICK AVENUE TURNING LEFT INTO CANNONGATE ROAD ALONG N3 OFF RAMP AND USING THE SAME ROUTE PROCEEDING TO KK HOSTEL TAXI RANK.

12.11 2206PB21004R00048115 - CLERMONT TO DURBAN

> FROM CLERMONT TAXI RANK TURN RIGHT INTO CLERMONT ROAD TURN LEFT INTO OTTO VOLEK ROAD JOIN STAPLETON ROAD, TURN RIGHT INTO M13 JOIN N3, WESTERN FREE WAY TURN RIGHT INTO GREY STREET TURN LEFT INTO MEST STREET TURN LEFT INTO ALIWAL STREET TURN LEFT INTO LEFT INTO MESTREET, TURN RIGHT INTO RUSSEL STREET, TURN LEFT INTO LEPOPOLD, JOIN MARKET STREET, UNIVERSITY AVENUE TURN RIGHT INTO RANK NO. 231 WARWICK AVENUE AND RETURN WITH WARWICK AVENUE TURN LEFT INTO CANNONGATE ROAD INTO N3 OFF RAMP AND USE SAME ROUTE TO CLERMONT TAXI RANK

12.12

21004R2206P900048121 - CONDITIONS
GENERAL CONDITIONS APPLICABLE TO ALL ROUTES:
1).PASSENGERS MAY BE PICKED UP AND/OR SET DOWN ONLY AT DESIGNATED TAXI RANKS OR TAXI STOPS, WHICH SHALL EXCLUDE BUS STOPS.
2) ON THE INBOUND TRIP TO DURBAN, NO PASSENGERS MAY BE PICKED UPEN ROUTE FROM ENTERING THE N3, UNTIL REACHING UNIVERSITY
AVENUE TAXI RANK NO. 231

3) ON THE TRIP TO MOLWENI WYEBANK, NO PASSENGERS MAY BE SET DOWN UNTIL REACHING M13.

4) ENTRY OR RANKING ON PRIVATE PROPERTY IS NOT PERMITTED WITHOUT THE WRITTEN PERMISSION OF THE LANDLORD, A COPY OF WHICH MUST BE SUPPLIED TO THE BOARD.

5) WITHOUT HAVING ENTERED INTO AN AGREEMENT WITH OTHER OPERATORS ON A COMMON ROUTE, AS CONTEMPLATED BY SECTION 88(2) OF

5) WITHOUT HAVING ENTERED INTO AN AGREEMENT WITH OTHER OPERATORS ON A COMMON ROUTE, AS CONTEMPLATED BY SECTION 88(2) OF ACT 2000, THE PICKING UP OR SETTING OF PASSENGERS ON SUCH AGREEMENT MUST BE SUPPLIED TO THE BOARD.

6) AT RANKS, WHETHER ON-STREET OR OFF-STREET, ONLY THE TAXIS THAT CAN BE ACCOMADATED IN THE DEMARCATED AREA MAY OCCUPY THE RANK. EXCESS VEHICLES MUST HOLD ELSEWHERE.

7) PRANK PERMITS OR LETTERS OF AUTHORITY MUST BE PRODUCED IN RESPECT OF ALL RANKS IN MUNICIPAL AREAS, IN PARTICULAR MAJOR TOWNS AND CITIES AND IN PARTICULAR INTER-PROVINCIAL DESTINATIONS.

8) THE ALLOCATION OF ANY ROUTE OR PORTION OF ROUTE IS SUBJECT TO THE CONDITION THAT IT HAS BEEN APPROVED AND ALLOCATED IN GOOD FAITH AND THAT SUCH ROUTE WILL BE INVALID SHOULD IT TRANSPIRE THAT THE ROUTE OR PORTION THERE OF WILL, OR HAS CAUSED CONFLICT DUE TO IT HAVING BEEN APPROVED BASED ON INCORRECT OR FALSE INFORMATION SUPPLIED TO THE BOARD OR AS RESULT OF AN ERROR. IN SUCH INSTANCE THE OPERATING LICENCE MUST BE RETURNED TO THE BOARD FOR CORRECTION. 9) THE VEHICLE MUST BE COVERED BY MOTOR VEHICLE INSURANCE AS WELL AS PERSONAL LIABILITY INSURANCE

12.13 2206PC2206LS00050241 - KWADABEKA D TO DURBAN

FROM KWADABEKA D TAXI RANK, PASSING KWADABEKA CLINIC TURN RIGHT INTO NORTH ROAD, TURN RIGHT INTO 3RD AVENUE, JOIN DINKLEMAN ROAD, JOIN OTTO VOLEK ROAD, JOIN STAPLETON ROAD, TURN LEFT TO M13, JOIN N3, WESTERN FREE WAY, TURN RIGHT INTO GREY STREET, TURN LEFT INTO WEST STREET, TURN LEFT INTO ALIWAL STREET, TURN LEFT INTO PINE STREET, TURN RIGHT INTO RUSSEL STREET, TURN LEFT INTO LEOPOLD STREET, TURN RIGHT INTO CITY MARKET, UNIVERSITY AVENUE, TURN RIGHT INTO RANK NO. 231 WARWICK AVENUE AND RETURN WITH WARWICK AVENUE, TURN LEFT INTO CANNONGATE ROAD ALONG N3 OFF RAMP AND USING THE SAME ROUTE IN THE OPPOSITE DIRECTION AND PROCEED TO KWADABEKA D TAXI RANK.

12.14 2206PC2206LS00050243 - KK HOSTEL TO DURBAN

> FROM KK TAXI RANK TURN LEFT INTO NORTH ROAD, TURN RIGHT INTO 12TH STREET JOIN DINKELMAN ROAD JOIN OTTO VOLEK ROAD, JOIN STAPLETON ROAD, TURN RIGHT INTO M13 JOIN N3, TURN RIGHT INTO WESTERN FREEWAY, TURN RIGHT INTO GREY STREET, TURN LEFT INTO WEST STREET, TURN LEFT INTO AILWAL STREET, TURN LEFT INTO PINE STREET, TURN RIGHT INTO RUSSEL STREET, TURN LEFT INTO LEOPOLD STREET, TO CITY MARKET, UNIVERSITY AVENUE, TURN RIGHT INTO RANK NO. 231/ WARWICK AVENUE AND RETURN WITH WARWICK AVENUE TURNING LEFT INTO CANNONGATE ROAD ALONG N3 OFF RAMP AND USING THE SAME ROUTE PROCEEDING TO KK HOSTEL TAXI RANK.

12.15 2206PC2206RK00050246 - KK HOSTEL TO PINETOWN

FROM KK RANK TURN LEFT INTO NORTH ROAD, TURN RIGHT INTO 12TH STREET, JOIN DINKELMAN ROAD, TURN RIGHT INTO SHEPSTONE ROAD, TURN RIGHT INTO CROMPTON STREET, TURN RIGHT INTO UNION LANE, TURN LEFT INTO GLENUGIE ROAD, JOIN MOODIE STREET, TURN LEFT INTO HILL STREET TAXI RANK AND RETURN WITH HILL STREET, TURN LEFT INTO MOODIE STREET, JOIN GLENUGIE ROAD, TURN RIGHT INTO LATT STREET, TURN LEFT INTO STREET, TURN LEFT IN

12.16 2206LS2206RK00050252 - DURBAN TO PINETOWN

FROM RANK NO. 231 TAKING CANNONGATE ROAD OFF-RAMP, JOIN N3, TO JOIN M13 TO JOIN UNDERWOOD ROAD TURN INTO CAVERSHAME TURN LEFT INTO RAILWAY STREET TURN LEFT INTO HILL STREET AND INTO HILL STREET TAXI RANK AND RETURN ALONG THE SAME ROUTE IN REVERSE

12.17 2206LS2206P900050254 - DURBAN TO WESTVILLE PRISON

> FROM UNIVERSITY AVENUE TAXI RANK INTO WARWICK AVENUE, LEFT INTO CANNONGATE ROAD, INTO WESTERN FREEWAY (N3) LEFT INTO OFF-RAMP TO SPINE ROAD ALONG SPINE ROAD, RIGHT INTO SPINE ROAD EXT. LEADING TO THE WESTVILLE PRISON. FROM WESTVILLE PRISON TURN LEFT INTO SPINE ROAD, TURN TO N3, JOIN WESTERN FREE WAY, TURN RIGHT TO MARKET STREET, UNIVERSITY AVENUE TURN RIGHT TO RANK NO.231 WARWICK AVENUE.

12.18 2206PC21004R00048109 - KWADABEKA A TO DURBAN

> FROM KWADABEKA A TAXI RANK, PASSING KK HOSTEL TURN LEFT INTO NORTH ROAD, TURN RIGHT INTO 3RD AVENUE JOIN DINKELMAN ROAD, JOINING OTTO VOLEK ROAD, JOIN STAPLETON ROAD, JOIN M13, JOIN N3 TURN RIGHT INTO WESTERN FREEWAY, TURN RIGHT INTO GREY STREET TURN LEFT INTO WEST STREET, TURN LEFT INTO ALIWAL STREET, TURN LEFT INTO PINE STREET, TURN RIGHT INTO RUSSEL STREET, TURN LEFT INTO PLOPOLD STREET, TO CITY MARKET, UNIVERSITY AVENUE TURN RIGHT INTO RANK NO. 231 WARWICK AVENUE AND RETURN WITH WARWICK AVENUE AND RETURN WITH WARWICK AVENUE AND RETURN WITH WARWICK AVENUE TURN LEFT INTO CANNONGATE ROAD ALONG N3 OFF RAMP AND USING THE SAME ROUTE IN THE OPPOSITE DIRECTION AND PROCEED TO KWA-DABEKA "A" TAXI RANK.



LGKZNG07-2021-MAY REGION: ALL

### 12.19 21004R2206RK00048119 - CLERMONT TO PINETOWN

FROM CLERMONT TAXI RANK TURN RIGHT INTO CLERMONT ROAD JOIN POSSELT ROAD JOIN SHEPSTONE ROAD, TURN RIGHT INTO CROMPTON STREET, TURN RIGHT INTO UNION LANE, TURN LEFT INTO GLENUGIE ROAD JOIN MOODIE STREET, TURN RIGHT INTO HILL STREET INTO HILL STREET TAXI RANK.

#### RETURN

FROM HILL STREET TURN LEFT INTO MOODIE STREET JOIN GLENUGIE ROAD, TURN RIGHT INTO LAUTH STREET, TURN LEFT INTO CROMPTON STREET, TURN LEFT INTO SHEPSTONE ROAD JOIN POSSELT ROAD JOIN CLERMONT ROAD TURN RIGHT INTO NORTH ROAD TO CLERMONT TAXI RANK.

### 12.20 21004R2206P900048120 - CLERMONT TO WESTMEAD

FROM CLERMONT TAXI RANK TURN INTO CLERMONT ROAD JOIN POSSELT ROAD JOIN SHEPSTONE ROAD, TURN RIGHT INTO CROMPTON STREET, TURN RIGHT INTO LAUGHT STREET, TURN LEFT INTO GLENUGIE ROAD, TURN LEFT INTO OLD MAIN ROAD, JOIN RICHMOND ROAD, TURN RIGHT INTO TRAFFORD ROAD JOIN GOODWOOD ROAD, TURN LEFT INTO MAHOGANY ROAD A TO A DESIGNATED TAXI STOP AND RETURN ALONG THE SAME ROUTE TO CLERMONT TAXI RANK.

FROM CLERMONT TAXI RANK TURN RIGHT INTO CLERMONT ROAD JOIN POSSELT ROAD JOIN SHEPSTONE ROAD, TURN RIGHT INTO CROMPTON STREET, TURN RIGHT INTO LAUTH STREET, TURN LEFT INTO GLENUGIE ROAD, TURN RIGHT INTO OLD MAIN ROAD JOIN RICHMOND ROAD, TURN RIGHT INTO TRAFFORD ROAD JOIN HILLCLIMB ROAD TO MONZA TO A DESIGNATED TAXI STOP AND RETURN TO CLERMONT TAXI RANK ALONG THE SAME ROUTE.

FROM CLERMONT TAXI RANK TURN RIGHT INTO CLERMONT ROAD JOIN POSSELT ROAD SHEPSTONE ROAD, TURN RIGHT INTO CROMPTON STREET, TURN RIGHT INTO LAUTH STREET, TURN LEFT INTO GLENUGIE ROAD TURN RIGHT INTO OLD MAIN ROAD JOIN RICHMOND ROAD, TURN RIGHT INTO ALEXANDER ROAD, TURN LEFT TO MALCOLM ROAD, TURN RIGHT INTO CLARK ROAD, TURN LEFT INTO ALEXANDER ROAD TO A DESIGNATED TAXI STOP AND RETURN ALONG THE SAME ROUTE TO CLERMONT TAXI RANK.

### 12.21 2206PC2206RK00050236 - KWADABEKA A TO PINETOWN

FROM KWADABEKA A TAXI RANK, PASSING KK HOSTEL TURN LEFT INTO NORTH ROAD, TURN LEFT INTO 3RD AVENUE JOINING DINKELMAN ROAD, TURN RIGHT INTO SHEPSTONE ROAD, TURN RIGHT INTO CROMPTON STREET, TURN RIGHT INTO UNION LANE, TURN LEFT INTO GLENUGIE ROAD JOINING MOODIE STREET, TURN LEFT INTO HILL STREET, INTO HILL STREET TAXI RANK AND RETURN WITH HILL STREET, TURN LEFT INTO MOODIE STREET JOIN GLENUGIE ROAD TURN RIGHT INTO LAUTH STREET, TURN LEFT INTO CROMPTON STREET, TURN LEFT INTO SHEPSTONE ROAD TURN RIGHT INTO DINKELMAN ROAD TURN LEFT INTO NORTH ROAD, AND PROCEED TO KWA-DABEKA A TAXI RANK.

### 12.22 2206PC2206RK00050238 - KWADABEKA D TO PINETOWN

FROM KWA DABEKA, D TAXI RANK, PASSING KWA- DABEKA CLINIC TURN RIGHT INTO NORTH ROAD, TURN RIGHT INTO 3RD AVENUE JOIN DINKELMAN ROAD, TURN RIGHT INTO SHEPSTONE ROAD, TURN RIGHT INTO SHEPSTONE ROAD, TURN RIGHT INTO GLENUGIE ROAD JOIN MOODIE STREET, TURN RIGHT INTO HILL STREET, INTO HILL STREET, TURN BIGHT INTO MOODIE STREET, TURN RIGHT INTO LAUTH STREET, TURN LEFT INTO SHEPSTONE ROAD, TURN RIGHT INTO LAUTH STREET, TURN LEFT INTO CROMPTON STREET, TURN LEFT INTO SHEPSTONE ROAD, TURN RIGHT INTO DINKELMAN ROAD, TURN LEFT INTO 1ST AVENUE, LEFT INTO NORTH ROAD AND PROCEED TO KWA DABEKA "D" TAXI RANK.

### 12.23 2206PC2206RK00050247 - KK HOSTEL TO WESTMEAD

FROM KK TAXI RANK TURN LEFT INTO NORTH ROAD, TURN RIGHT INTO 12TH STREET, JOIN DINKELMAN ROAD, TURN RIGHT INTO SHEPSTONE ROAD, TURN LEFT INTO CROMPTON STREET, TURN RIGHT INTO LAUTH STREET, TURN LEFT INTO GLENUGIE ROAD, TURN RIGHT INTO OLD MAIN ROAD, RICHMOND ROAD, TURN RIGHT INTO TARFFORD STREET, JOIN GOODWOOD ROAD, TURN LEFT INTO MAHOGANY ROAD TO A DESIGNATED TAXI STOP AND RETURN ALONG THE SAME ROUTE TO KK TAXI RANK.

FROM KK TAXI RANK TURN LEFT INTO NORTH ROAD, TURN RIGHT INTO 12TH STREET JOIN DINKELMAN ROAD, TURN RIGHT INTO SHEPSTONE ROAD, TURN RIGHT INTO CROMPTON STREET, TURN RIGHT INTO LAUGHT STREET, TURN LEFT INTO GLENUGIE ROAD, TURN RIGHT INTO OLD MAIN ROAD, RICHMOND ROAD, TURN RIGHT INTO TRAFFORD STREET JOIN HILLCLIMB ROAD, TO MONZA ROAD TO A DESIGNATED TAXI STOP, AND RETURN ALONG THE SAME ROUTE TO KK TAXI RANK.

FROM KK TAXI RANK TURN LEFT INTO NORTH ROAD, TURN RIGHT INTO 3RD AVENUE JOIN DINKELMAN
ROAD, TURN RIGHT INTO SHEPSTONE ROAD, TURN RIGHT INTO CROMPTON STREET, TURN RIGHT INTO LAUGHT ROAD, TURN LEFT INTO GLENUGIE
ROAD, TURN RIGHT INTO OLD MAIN ROAD, RICHMOND ROAD, TURN RIGHT INTO ALEXANDER ROAD, TURN LEFT INTO MALCOM ROAD, TURN RIGHT
INTO CIRCUIT ROAD, TURN RIGHT INTO CLARK ROAD, TURN LEFT UNTO ALEXANDER ROAD TO A DESIGNATED TAXI STOP, AND RETURN ALONG THE
SAME ROUTE TO KK TAXI RANK.



LGKZNG07-2021-MAY **REGION: ALL** 

- Application Number: APP0129832 1)
- Applicant: LM MCHUNU 3) ID NO. 6207090485082

Association: CLERMONT AND KWADABEKA TAXI OWNERS ASS.

- Existing Licence Holder: NOT APPLICABLE 5) **ID NO. NOT APPLICABLE**
- Type of application: NEW OPERATING LICENCE 7)
- Vehicle Type: MINIBUS TAXI 9)
- Region: DURBAN WEST 11)

- Gazette Number: LGKZNG07-2021-MAY 2)
- Applicant Address: 4) P.O. BOX 716 CLERNAVILLE 3602
- **Existing Licence Holder Address:** NOT APPLICABLE 6)
- Operating Licence Number: LGKZN1503001698 8)
- 1 X 9-16 (SEATED) + 0 (STANDING) 10)
- 12.1 2206PC2206RK00048113 - KWADABEKA KK HOSTEL TO PINETOWN

FROM KK RANK TURN LEFT INTO NORTH ROAD TURN RIGHT INTO 12TH STREET JOIN DINKELMAN ROAD TURN RIGHT INTO SHEPSTONE ROAD TURN RIGHT INTO CROMPTON STREET TURN RIGHT INTO UNION LANE TURN LEFT INTO GLENUGIE ROAD JOIN MOODIE STREET TURN LEFT INTO HILL STREET INTO HILL STREET TAXI RANK AND RETURN WITH HILL STREET TURN LEFT INTO MOODIE STREET JOIN GLENUGIE ROAD TURN RIGHT INTO LAUTH STREET TURN LEFT INTO CROMPTON STREET TURN LEFT INTO SHEPSTONE ROAD TURN RIGHT INTO DUNKELMAN ROAD TURN RIGHT INTO 1ST AVENUE TURN LEFT INTO NORTH ROAD TURN RIGHT INTO AND INTO KK TAXI RANK.

12.2 2206PC2206R400048114 - KWADABEKA KK TO WESTMEAD

FROM KK TAXI RANK TURN LEFT INTO NORTH ROAD, TURN RIGHT INTO 12TH STREET, JOIN DINKELMAN ROAD TURN RIGHT INTO SHEPSTONE ROAD TURN LEFT INTO CROMPTON STREET TURN RIGHT INTO LAUTH STREET TURN LEFT INTO GLENUGIE ROAD TURN RIGHT INTO OLD MAIN ROAD, RICHMOND ROAD TURN RIGHT INTO TRAFFORD STREET JOIN GOODWOOD ROAD TURN LEFT INTO MAHOGANY ROAD TO A DESIGNATED TAXI STOP AND RETURN ALONG THE SAME ROUTE TO KK TAXI RANK. (11) KK TO WESTMEAD / METROFILE FROM KK TAXI RANK TURN LEFT INTO NORTH ROAD TURN RIGHT INTO 12TH STREET JOIN DINKELMAN ROAD TURN RIGHT INTO SHEPSTONE ROAD TURN RIGHT INTO CROMPTON STREET TURN RIGHT INTO LAUGHT STREET TURN LEFT INTO MORD TURN RIGHT INTO OLD MAIN ROAD TURN RIGHT INTO TRAFFORD STREET JOIN HILLCLIMB ROAD TO MONZA ROAD TO A DESIGNATED TAXI STOP AND RETURN ALONG THE SAME ROUTE TO KK TAXI RANK. (111) KK TO WESTMEAD / BAKERYFROM KK TAXI RANK TURN LEFT INTO NORTH ROAD, TURN RIGHT INTO 3D AVENUE JOIN DINKELMAN ROAD TURN RIGHT INTO SHEPSTONE ROAD TURN RIGHT INTO CROMPTON STREET TURN RIGHT INTO LAUGHT ROAD, TURN LEFT INTO GLENUGIE ROAD, TURN RIGHT INTO CLOUR ROAD TURN RIGHT INTO ALEXANDE ROAD, TURN LEFT INTO MALCOM ROAD TURN RIGHT INTO CHEVIR ROAD TURN RIGHT INTO ALEXANDE ROAD, TURN LEFT INTO MALCOM ROAD TURN RIGHT INTO CHEVIR FAME ROUTE TO ALEXANDER ROAD. TURN RIGHT INTO CHEVIR SAME ROUTE TO RESAME ROUTE TO R RIGHT INTO CLARK ROAD TURN LEFT INTO ALEXANDER ROAD TO A DESIGNATED TAXI STOP AND RETURN ALONG THE SAME ROUTE TO KK TAXI

12.3 2206PB2206RK00048116 - CLERMONT TO PINETOWN

FROM CLERMONT TAXI RANK TURN RIGHT INTO CLERMONT ROAD JOIN POSSELT ROAD JOIN SHEPSTONE ROAD, TURN RIGHT INTO CROMPTON STREET, TURN RIGHT INTO UNION LANE, TURN LEFT INTO GLENUGIE ROAD JOIN MOODIE, TURN RIGHT INTO HILL STREET INTO HILL STREET TAXI RANK AND RETURN WITH HILL STREET TURN LEFT INTO MOODIE STREET JOIN GLENUGIE ROAD TURN RIGHT INTO LAUGHT STREET, TURN LEFT INTO CLERMONT ROAD JOIN CLERMONT ROAD TURN RIGHT INTO NORTH TO CLERMONT TAXI RANK.

2206PB2206R400048117 - CLERMONT TO WESTMEAD 12.4

FROM CLERMONT TAXI RANK TURN RIGHT INTO CLERMONT ROAD JOIN POSSELT ROAD SHEPSTONE ROAD, TURN RIGHT INTO CROMPTON STREET TURN RIGHT INTO LAUGHT STREET TURN LEFT INTO GLENUGIE ROAD, TURN LEFT INTO OLD MAIN ROAD, JOIN RICHMOND ROAD, TURN RIGHT INTO TRAFFORD ROAD JOIN GOODWOOD ROAD, TURN LEFT INTO MAHOGANY ROAD A TO A DESIGNATED TAXI STOP AND RETURN ALONG THE SAME ROUTE TO CLERMONT TAXI RANK. (II)CLERMONT TO WESTMEAD/METROCILE AND RETURN FROM CLERMONT TAXI RANK TURN RIGHT INTO CLERMONT ROAD JOIN POSSELT ROAD JOIN SHEPSTONE ROAD TURN RIGHT INTO CROMPTON STREET TURN RIGHT INTO LAUGHT STREET TURN LEFT INTO GLENUGIE ROAD TURN RIGHT INTO OLD MAIN ROAD JOIN RICHMOND ROAD TURN RIGHT INTO TRAFFORD ROAD JOIN HILCLIMB ROAD TO MONZA ROAD TO A DESIGNATED TAXI STOP AND RETURN TO CLERMONT TAXI RANK ALONG THE SAME ROUTE. (III) CLERMONT TO WESTMEAD/BAKERY AND RETURN FROM CLERMONT TAXI RANK TURN RIGHT INTO CLERMONT ROAD JOIN POSSELT ROAD JOIN SHEPSTONE ROAD TURN RIGHT INTO CROMPTON STREET TURN RIGHT INTO CLERMONT ROAD JOIN ROSDELT ROAD JOIN SHEPSTONE ROAD TURN RIGHT INTO COMPTON STREET TURN RIGHT INTO CLERMONT ROAD JOIN RIGHT INTO CLERMONT ROAD JOIN RIGHT INTO CLERMONT ROAD TURN RIGHT INTO CLERMONT TAXI RANK.

12.5 21004R2206RK00048118 - CLERMONT TO DURBAN

FROM CLERMONT TAXI RANK TURN RIGHT INTO CLERMONT ROAD, JOIN POSSELT ROAD, TURN LEFT INTO OTTO VOLEK ROAD JOIN STAPLETON ROAD, TURN RIGHT INTO M13 JOIN N3, WESTERN FREE WAY, TURN RIGHT INTO GREY STREET, TURN LEFT INTO WEST STREET, TURN LEFT INTO ALIWAL STREET, TURN LEFT INTO PINE STREET, TURN RIGHT INTO RUSSELL STREET, TURN LEFT INTO LEOPOLD STREET, JOIN MARKET STREET, UNIVERSITY AVENUE TURN RIGHT INTO RANK NO.231 WARWICK AVENUE AND RETURN WITH WARWICK AVENUE, TURN LEFT INTO CANNONGATE ROAD ONTO N3 OFF RAMP AND USE SAME ROUTE TO CLERMONT TAXI RANK.

12.6 2206PC2206RK00048107 - KWADABEKA TO PINETOWN

FROM KWADABEKA A TAXI RANK, PASSING KK HOSTEL TURN LEFT INTO NORTH ROAD, TURN LEFT INTO 3RD AVENUE, JOINING DINKELMAN ROAD, TURN RIGHT INTO SHEPSTONE ROAD, TURN RIGHT INTO CROMPTON STREET, TURN RIGHT INTO UNION LANE, TURN LEFT INTO GLENUGIE ROAD JOINING MOODIE STREET, TURN LEFT INTO HILL STREET, INTO HILL STREET TAXI RANK AND RETURN WITH HILL STREET, TURN LEFT INTO MOODIE STREET JOIN STREET JOIN GLENUGIE ROAD TURN RIGHT INTO LAUTH STREET, TURN LEFT INTO CROMPTON STREET, TURN LEFT INTO SHEPSTONE ROAD TURN RIGHT INTO DINKELMAN ROAD TURN LEFT INTO NORTH ROAD, AND PROCEED TO KWA-DABEKA "A" TAXI RANK.

12.7 2206PC21004R00048108 - KWADABEKA TO DURBAN

FROM KWADABEKA A TAXI RANK, PASSING KK HOSTEL TURN LEFT INTO NORTH ROAD, TURN RIGHT INTO 3RD AVENUE JOIN DINKELMAN ROAD, JOINING OTTO VOLEK ROAD, JOIN STAPLETON ROAD, JOIN M13, JOIN N3 TURN RIGHT INTO WESTERN FREEWAY, TURN RIGHT INTO GREY STREET TURN LEFT INTO WEST STREET, TURN LEFT INTO ALIWAL STREET, TURN LEFT INTO PINE STREET, TURN RIGHT INTO RUSSEL STREET, TURN LEFT INTO LEOPOLD STREET, TO CITY MARKET, UNIVERSITY AVENUE TURN RIGHT INTO RANK NO. 231 WARWICK AVENUE AND RETURN WITH WARWICK AVENUE TURN LEFT INTO CANNONIGATE ROAD ALONG N3 OFF RAMP AND USING THE SAME ROUTE IN THE OPPOSITE DIRECTION AND PROCEED TO KWA-DABEKA "A" TAXI RANK.

12.8 2206PC2206RK00048110 - KWADABEKA TO PINETOWN

> FROM KWA-DABEKA D TAXI RANK. PASSING KWA-DABEKA CLINIC TURN RIGHT INTO NORTH ROAD. TURN RIGHT INTO 3RD AVENUE JOIN DINKELMAN FROM KWA-DABERA D TA'A RAINA. TA'SSING AWA-DABERA CLINIC TURN RIGHT INTO NORTH ROUD, TURN RIGHT INTO SHE PAYENG SUID DIRNELIMAL ROAD, TURN RIGHT INTO HILD STREET, TURN RIGHT INTO HILD STREET INTO GLENUGIE ROAD JOIN MOODIE STREET, TURN RIGHT INTO HILL STREET, TURN DEFT INTO MOODIE STREET, JOIN GLENUGIE ROAD, TURN RIGHT INTO LAUTH STREET, TURN LEFT INTO STREET, TURN STREET, TURN LEFT INTO STREET, TURN STREET, TURN STREET, TURN LEFT INTO STREET, TURN STREET, TURN STREET, TURN LEFT INTO STREET, TURN STREE



LGKZNG07-2021-MAY

**REGION: ALL** 

#### 12.9 2206PC21004R00048111 - KWADABEKA D TO DURBAN

FROM KWA-DABEKA D TAXI RANK, PASSING KWA-DABEKA CLINIC TURN RIGHT INTO NORTH ROAD TURN RIGHT INTO 3RD AVENUE JOIN DINKELMAN ROAD, JOIN OTTO VOLEK ROAD JOIN STAPLETON ROAD, TURN LEFT TO M13 JOIN WESTERN FREE WAY, TURN RIGHT INTO GREY STREET TURN LEFT INTO LEOPOLD STREET TURN LEFT INTO ALIWAL STREET TURN LEFT INTO PINE STREET, TURN RIGHT INTO RUSSEL STREET TURN LEFT INTO LEOPOLD STREET TURN RIGHT INTO CONTROL STREET TURN RIGHT INTO CONTROL STREET TURN WITH WARWICK AVENUE AND RETURN WITH WARWICK AVENUE TURN LEFT INTO CANNONGATE ROAD ALONG N3 OFF RAMP AND USING THE SAME ROUTE IN THE OPPOSITE DIRECTION AND PROCEED TO KWA-DABEKA "D" TAXI RANK.

12.10 2206PC21004R00048112 - KWADABEKA KK HOSTEL TO DURBAN

FROM KK TAXI RANK TURN LEFT INTO NORTH ROAD TURN RIGHT INTO 12TH STREET JOIN DINKELMAN ROAD OTTO VOLEK ROAD JOIN STAPLETON ROAD TURN RIGHT INTO M13 JOIN N3 TURN RIGHT INTO WESTERN FREEWAY, TURN RIGHT INTO GREY STREET TURN LEFT INTO WEST STREET TURN LEFT INTO LEOPOLD STREET, TURN LEFT INTO ALIWAY STREET TURN LEFT INTO PINE STREET, TURN RIGHT INTO RUSSEL STREET, TURN LEFT INTO LEOPOLD STREET, TO CITY MARKET, UNIVERSITY AVENUE TURN RIGHT INTO RANK NO.231/ WARWICK AVENUE AND RETURN AND RETURN WITH WARWICK AVENUE TURNING LEFT INTO CANNONGATE ROAD ALONG N3 OFF RAMP AND USING THE SAME ROUTE PROCEEDING TO KK HOSTEL TAXI RANK.

12.11 2206PB21004R00048115 - CLERMONT TO DURBAN

> FROM CLERMONT TAXI RANK TURN RIGHT INTO CLERMONT ROAD TURN LEFT INTO OTTO VOLEK ROAD JOIN STAPLETON ROAD, TURN RIGHT INTO M13 JOIN N3, WESTERN FREE WAY TURN RIGHT INTO GREY STREET TURN LEFT INTO MEST STREET TURN LEFT INTO ALIWAL STREET TURN LEFT INTO LEFT INTO MESTREET, TURN RIGHT INTO RUSSEL STREET, TURN LEFT INTO LEPOPOLD, JOIN MARKET STREET, UNIVERSITY AVENUE TURN RIGHT INTO RANK NO. 231 WARWICK AVENUE AND RETURN WITH WARWICK AVENUE TURN LEFT INTO CANNONGATE ROAD INTO N3 OFF RAMP AND USE SAME ROUTE TO CLERMONT TAXI RANK

#### 12.12

21004R2206P900048121 - CONDITIONS
GENERAL CONDITIONS APPLICABLE TO ALL ROUTES:
1).PASSENGERS MAY BE PICKED UP AND/OR SET DOWN ONLY AT DESIGNATED TAXI RANKS OR TAXI STOPS, WHICH SHALL EXCLUDE BUS STOPS.
2) ON THE INBOUND TRIP TO DURBAN, NO PASSENGERS MAY BE PICKED UPEN ROUTE FROM ENTERING THE N3, UNTIL REACHING UNIVERSITY
AVENUE TAXI RANK NO. 231

3) ON THE TRIP TO MOLWENI WYEBANK, NO PASSENGERS MAY BE SET DOWN UNTIL REACHING M13.

4) ENTRY OR RANKING ON PRIVATE PROPERTY IS NOT PERMITTED WITHOUT THE WRITTEN PERMISSION OF THE LANDLORD, A COPY OF WHICH MUST BE SUPPLIED TO THE BOARD.

5) WITHOUT HAVING ENTERED INTO AN AGREEMENT WITH OTHER OPERATORS ON A COMMON ROUTE, AS CONTEMPLATED BY SECTION 88(2) OF

5) WITHOUT HAVING ENTERED INTO AN AGREEMENT WITH OTHER OPERATORS ON A COMMON ROUTE, AS CONTEMPLATED BY SECTION 88(2) OF ACT 2000, THE PICKING UP OR SETTING OF PASSENGERS ON SUCH AGREEMENT MUST BE SUPPLIED TO THE BOARD.

6) AT RANKS, WHETHER ON-STREET OR OFF-STREET, ONLY THE TAXIS THAT CAN BE ACCOMADATED IN THE DEMARCATED AREA MAY OCCUPY THE RANK. EXCESS VEHICLES MUST HOLD ELSEWHERE.

7) PRANK PERMITS OR LETTERS OF AUTHORITY MUST BE PRODUCED IN RESPECT OF ALL RANKS IN MUNICIPAL AREAS, IN PARTICULAR MAJOR TOWNS AND CITIES AND IN PARTICULAR INTER-PROVINCIAL DESTINATIONS.

8) THE ALLOCATION OF ANY ROUTE OR PORTION OF ROUTE IS SUBJECT TO THE CONDITION THAT IT HAS BEEN APPROVED AND ALLOCATED IN GOOD FAITH AND THAT SUCH ROUTE WILL BE INVALID SHOULD IT TRANSPIRE THAT THE ROUTE OR PORTION THERE OF WILL, OR HAS CAUSED CONFLICT DUE TO IT HAVING BEEN APPROVED BASED ON INCORRECT OR FALSE INFORMATION SUPPLIED TO THE BOARD OR AS RESULT OF AN ERROR. IN SUCH INSTANCE THE OPERATING LICENCE MUST BE RETURNED TO THE BOARD FOR CORRECTION. 9) THE VEHICLE MUST BE COVERED BY MOTOR VEHICLE INSURANCE AS WELL AS PERSONAL LIABILITY INSURANCE

12.13 2206PC2206LS00050241 - KWADABEKA D TO DURBAN

FROM KWADABEKA D TAXI RANK, PASSING KWADABEKA CLINIC TURN RIGHT INTO NORTH ROAD, TURN RIGHT INTO 3RD AVENUE, JOIN DINKLEMAN ROAD, JOIN OTTO VOLEK ROAD, JOIN STAPLETON ROAD, TURN LEFT TO M13, JOIN N3, WESTERN FREE WAY, TURN RIGHT INTO GREY STREET, TURN LEFT INTO WEST STREET, TURN LEFT INTO ALIWAL STREET, TURN LEFT INTO PINE STREET, TURN RIGHT INTO RUSSEL STREET, TURN LEFT INTO LEOPOLD STREET, TURN RIGHT INTO CITY MARKET, UNIVERSITY AVENUE, TURN RIGHT INTO RANK NO. 231 WARWICK AVENUE AND RETURN WITH WARWICK AVENUE, TURN LEFT INTO CANNONGATE ROAD ALONG N3 OFF RAMP AND USING THE SAME ROUTE IN THE OPPOSITE DIRECTION AND PROCEED TO KWADABEKA D TAXI RANK.

12.14 2206PC2206LS00050243 - KK HOSTEL TO DURBAN

> FROM KK TAXI RANK TURN LEFT INTO NORTH ROAD, TURN RIGHT INTO 12TH STREET JOIN DINKELMAN ROAD JOIN OTTO VOLEK ROAD, JOIN STAPLETON ROAD, TURN RIGHT INTO M13 JOIN N3, TURN RIGHT INTO WESTERN FREEWAY, TURN RIGHT INTO GREY STREET, TURN LEFT INTO WEST STREET, TURN LEFT INTO AILWAL STREET, TURN LEFT INTO PINE STREET, TURN RIGHT INTO RUSSEL STREET, TURN LEFT INTO LEOPOLD STREET, TO CITY MARKET, UNIVERSITY AVENUE, TURN RIGHT INTO RANK NO. 231/ WARWICK AVENUE AND RETURN WITH WARWICK AVENUE TURNING LEFT INTO CANNONGATE ROAD ALONG N3 OFF RAMP AND USING THE SAME ROUTE PROCEEDING TO KK HOSTEL TAXI RANK.

12.15 2206PC2206RK00050246 - KK HOSTEL TO PINETOWN

FROM KK RANK TURN LEFT INTO NORTH ROAD, TURN RIGHT INTO 12TH STREET, JOIN DINKELMAN ROAD, TURN RIGHT INTO SHEPSTONE ROAD, TURN RIGHT INTO CROMPTON STREET, TURN RIGHT INTO UNION LANE, TURN LEFT INTO GLENUGIE ROAD, JOIN MOODIE STREET, TURN LEFT INTO HILL STREET TAXI RANK AND RETURN WITH HILL STREET, TURN LEFT INTO MOODIE STREET, JOIN GLENUGIE ROAD, TURN RIGHT INTO LATT STREET, TURN LEFT INTO STREET, TURN LEFT IN

12.16 2206LS2206RK00050252 - DURBAN TO PINETOWN

FROM RANK NO. 231 TAKING CANNONGATE ROAD OFF-RAMP, JOIN N3, TO JOIN M13 TO JOIN UNDERWOOD ROAD TURN INTO CAVERSHAME TURN LEFT INTO RAILWAY STREET TURN LEFT INTO HILL STREET AND INTO HILL STREET TAXI RANK AND RETURN ALONG THE SAME ROUTE IN REVERSE

12.17 2206LS2206P900050254 - DURBAN TO WESTVILLE PRISON

> FROM UNIVERSITY AVENUE TAXI RANK INTO WARWICK AVENUE, LEFT INTO CANNONGATE ROAD, INTO WESTERN FREEWAY (N3) LEFT INTO OFF-RAMP TO SPINE ROAD ALONG SPINE ROAD, RIGHT INTO SPINE ROAD EXT. LEADING TO THE WESTVILLE PRISON. FROM WESTVILLE PRISON TURN LEFT INTO SPINE ROAD, TURN TO N3, JOIN WESTERN FREE WAY, TURN RIGHT TO MARKET STREET, UNIVERSITY AVENUE TURN RIGHT TO RANK NO.231 WARWICK AVENUE.

12.18 2206PC21004R00048109 - KWADABEKA A TO DURBAN

FROM KWADABEKA A TAXI RANK, PASSING KK HOSTEL TURN LEFT INTO NORTH ROAD, TURN RIGHT INTO 3RD AVENUE JOIN DINKELMAN ROAD, JOINING OTTO VOLEK ROAD, JOIN STAPLETON ROAD, JOIN M13, JOIN N3 TURN RIGHT INTO WESTERN FREEWAY, TURN RIGHT INTO GREY STREET TURN LEFT INTO WEST STREET, TURN LEFT INTO ALIWAL STREET, TURN LEFT INTO PINE STREET, TURN RIGHT INTO RUSSEL STREET, TURN LEFT INTO PLOPOLD STREET, TO CITY MARKET, UNIVERSITY AVENUE TURN RIGHT INTO RANK NO. 231 WARWICK AVENUE AND RETURN WITH WARWICK AVENUE AND RETURN WITH WARWICK AVENUE AND RETURN WITH WARWICK AVENUE TURN LEFT INTO CANNONGATE ROAD ALONG N3 OFF RAMP AND USING THE SAME ROUTE IN THE OPPOSITE DIRECTION AND PROCEED TO KWA-DABEKA "A" TAXI RANK.



LGKZNG07-2021-MAY REGION: ALL

### 12.19 21004R2206RK00048119 - CLERMONT TO PINETOWN

FROM CLERMONT TAXI RANK TURN RIGHT INTO CLERMONT ROAD JOIN POSSELT ROAD JOIN SHEPSTONE ROAD, TURN RIGHT INTO CROMPTON STREET, TURN RIGHT INTO UNION LANE, TURN LEFT INTO GLENUGIE ROAD JOIN MOODIE STREET, TURN RIGHT INTO HILL STREET INTO HILL STREET TAXI RANK.

#### RETURN

FROM HILL STREET TURN LEFT INTO MOODIE STREET JOIN GLENUGIE ROAD, TURN RIGHT INTO LAUTH STREET, TURN LEFT INTO CROMPTON STREET, TURN LEFT INTO SHEPSTONE ROAD JOIN POSSELT ROAD JOIN CLERMONT ROAD TURN RIGHT INTO NORTH ROAD TO CLERMONT TAXI RANK.

### 12.20 21004R2206P900048120 - CLERMONT TO WESTMEAD

FROM CLERMONT TAXI RANK TURN INTO CLERMONT ROAD JOIN POSSELT ROAD JOIN SHEPSTONE ROAD, TURN RIGHT INTO CROMPTON STREET, TURN RIGHT INTO LAUGHT STREET, TURN LEFT INTO GLENUGIE ROAD, TURN LEFT INTO OLD MAIN ROAD, JOIN RICHMOND ROAD, TURN RIGHT INTO TRAFFORD ROAD JOIN GOODWOOD ROAD, TURN LEFT INTO MAHOGANY ROAD A TO A DESIGNATED TAXI STOP AND RETURN ALONG THE SAME ROUTE TO CLERMONT TAXI RANK.

FROM CLERMONT TAXI RANK TURN RIGHT INTO CLERMONT ROAD JOIN POSSELT ROAD JOIN SHEPSTONE ROAD, TURN RIGHT INTO CROMPTON STREET, TURN RIGHT INTO LAUTH STREET, TURN LEFT INTO GLENUGIE ROAD, TURN RIGHT INTO OLD MAIN ROAD JOIN RICHMOND ROAD, TURN RIGHT INTO TRAFFORD ROAD JOIN HILLCLIMB ROAD TO MONZA TO A DESIGNATED TAXI STOP AND RETURN TO CLERMONT TAXI RANK ALONG THE SAME ROLITE

FROM CLERMONT TAXI RANK TURN RIGHT INTO CLERMONT ROAD JOIN POSSELT ROAD SHEPSTONE ROAD, TURN RIGHT INTO CROMPTON STREET, TURN RIGHT INTO LAUTH STREET, TURN LEFT INTO GLENUGIE ROAD TURN RIGHT INTO OLD MAIN ROAD JOIN RICHMOND ROAD, TURN RIGHT INTO ALEXANDER ROAD, TURN LEFT TO MALCOLM ROAD, TURN RIGHT INTO CLARK ROAD, TURN LEFT INTO ALEXANDER ROAD TO A DESIGNATED TAXI STOP AND RETURN ALONG THE SAME ROUTE TO CLERMONT TAXI RANK.

### 12.21 2206PC2206RK00050236 - KWADABEKA A TO PINETOWN

FROM KWADABEKA A TAXI RANK, PASSING KK HOSTEL TURN LEFT INTO NORTH ROAD, TURN LEFT INTO 3RD AVENUE JOINING DINKELMAN ROAD, TURN RIGHT INTO SHEPSTONE ROAD, TURN RIGHT INTO WIND LANE, TURN LEFT INTO GLENUGIE ROAD JOINING MOODIE STREET, TURN LEFT INTO HILL STREET, INTO HILL STREET TAXI RANK AND RETURN WITH HILL STREET, TURN LEFT INTO MOODIE STREET JOIN GLENUGIE ROAD TURN RIGHT INTO LAUTH STREET, TURN LEFT INTO CROMPTON STREET, TURN LEFT INTO SHEPSTONE ROAD TURN RIGHT INTO DINKELMAN ROAD TURN LEFT INTO NORTH ROAD, AND PROCEED TO KWA-DABEKA A TAXI RANK.

### 12.22 2206PC2206RK00050238 - KWADABEKA D TO PINETOWN

FROM KWA DABEKA, D TAXI RANK, PASSING KWA- DABEKA CLINIC TURN RIGHT INTO NORTH ROAD, TURN RIGHT INTO 3RD AVENUE JOIN DINKELMAN ROAD, TURN RIGHT INTO SHEPSTONE ROAD, TURN RIGHT INTO SHEPSTONE ROAD, TURN RIGHT INTO GLENUGIE ROAD JOIN MOODIE STREET, TURN RIGHT INTO HILL STREET, INTO HILL STREET, TURN BIGHT INTO MOODIE STREET, TURN RIGHT INTO LAUTH STREET, TURN LEFT INTO SHEPSTONE ROAD, TURN RIGHT INTO LAUTH STREET, TURN LEFT INTO CROMPTON STREET, TURN LEFT INTO SHEPSTONE ROAD, TURN RIGHT INTO DINKELMAN ROAD, TURN LEFT INTO 1ST AVENUE, LEFT INTO NORTH ROAD AND PROCEED TO KWA DABEKA "D" TAXI RANK.

### 12.23 2206PC2206RK00050247 - KK HOSTEL TO WESTMEAD

FROM KK TAXI RANK TURN LEFT INTO NORTH ROAD, TURN RIGHT INTO 12TH STREET, JOIN DINKELMAN ROAD, TURN RIGHT INTO SHEPSTONE ROAD, TURN LEFT INTO CROMPTON STREET, TURN RIGHT INTO LAUTH STREET, TURN LEFT INTO GLENUGIE ROAD, TURN RIGHT INTO OLD MAIN ROAD, RICHMOND ROAD, TURN RIGHT INTO THAFFORD STREET, JOIN GOODWOOD ROAD, TURN LEFT INTO MAHOGANY ROAD TO A DESIGNATED TAXI STOP AND RETURN ALONG THE SAME ROUTE TO KK TAXI RANK.

FROM KK TAXI RANK TURN LEFT INTO NORTH ROAD, TURN RIGHT INTO 12TH STREET JOIN DINKELMAN ROAD, TURN RIGHT INTO SHEPSTONE ROAD, TURN RIGHT INTO CROMPTON STREET, TURN RIGHT INTO LAUGHT STREET, TURN LEFT INTO GLENUGIE ROAD, TURN RIGHT INTO OLD MAIN ROAD, RICHMOND ROAD, TURN RIGHT INTO TRAFFORD STREET JOIN HILLCLIMB ROAD, TO MONZA ROAD TO A DESIGNATED TAXI STOP, AND RETURN ALONG THE SAME ROUTE TO KK TAXI RANK.

FROM KK TAXI RANK TURN LEFT INTO NORTH ROAD, TURN RIGHT INTO 3RD AVENUE JOIN DINKELMAN
ROAD, TURN RIGHT INTO SHEPSTONE ROAD, TURN RIGHT INTO CROMPTON STREET, TURN RIGHT INTO LAUGHT ROAD, TURN LEFT INTO GLENUGIE
ROAD, TURN RIGHT INTO OLD MAIN ROAD, RICHMOND ROAD, TURN RIGHT INTO ALEXANDER ROAD, TURN LEFT INTO MALCOM ROAD, TURN RIGHT
INTO CIRCUIT ROAD, TURN RIGHT INTO CLARK ROAD, TURN LEFT UNTO ALEXANDER ROAD TO A DESIGNATED TAXI STOP, AND RETURN ALONG THE
SAME ROUTE TO KK TAXI RANK.



LGKZNG07-2021-MAY REGION: ALL

1)	Application Number: APP0129844	2)	Gazette Number: LGKZNG07-2021-MAY		
3)	Applicant: TH SOSIBO ID NO. 6109085466087 Association: BULWER & DONNYBROOK TAXI ASSOCIATION	4)	Applicant Address: P O BOX 115 BULWER 3244		
5)	Existing Licence Holder: NOT APPLICABLE ID NO. NOT APPLICABLE	6)	Existing Licence Holder Address: NOT APPLICABLE		
7)	Type of application: NEW OPERATING LICENCE	8)	Operating Licence Number: LGKZN0503000364		
9)	Vehicle Type: MINIBUS	10)	1 X 15 (SEATED) + 0 (STANDING)		
11)	Region: SISONKE				
12.1	22068T22068T00051153 - CHARTER SERVICE FROM BULWER TAXI ASSOCIATION TO POINT WITHIN THE PROVINCE OF KZN ONLY. NO PICKING UP OR SETTING DOWN OF PASSENGERS EN ROUTE.				
12.2	22068T22069U10051152 - CENTECOW MISSION TO IXOPO.				
	INBOUND FROM: CENTECOW MISSION ROUTE - PASSING: D1349, D1345, P427,MR8, MR23 TO IXOPO.				
	OUTBOUND: FROM: IXOPO ROUTE - PASSING: MR23, MR8,P427,D1345,D1349 TO CENTOCOW MISSION.				
12.3	22068T2100H300051144 - BULWER TO PIETERMARITZBURG.				
	INBOUND: FROM BULWER. ROUTE: MR7, MOSES MABHIDA (EDENDALE) ROAD, LANGALIBALELE (LONGMARKET) STREET, RETIEF STREET, PIETERMARITZ STREET, HAVELOCK STREET TO BAVERSTOCK TAXI TERMINAL-OFF PINE/HAVELOCK (KPC0037).				
	OUTBOUND: FROM BAVERSTOCK TAXI TERMINAL-OFF PINE/HAVELOCK (KPC0037). ROUTE -PASSING: HAVELOCK STREET,PINE STREET,MOSES MABHIDA(EDENDALE) ROAD, MR7 TO BULWER.				
12.4	2206SC2100H310051146 - CENTECOW TO PIETEMARITZBURG.				
	INBOUND: FROM CENTECOW MISSION. ROUTE - PASSING: (D1349, D1345, P427, P422), MR7 MOSES MABHIDA (EDENDALE)ROAD,LANGALIBALELE (LONGMARKET) STREET, RETIEF STREET,PIETERMARITZ STREET,HAVELOCK STREET TO (DESTINATION): BAVERSTOCK TAXI TERMINAL- OFF PINE/HAVELOCK (KPC0037).				
	OUTBOUND: FROM BAVERSTOCK TAXI TERMINAL-OFF PINE/HAVELOCK (KPC0037). ROUTE - PASSING: HAVELOCK STREET, PINE STREET, MOSES MABHIDA (EDENDALE) ROAD, MR7, (P422, P427, D1345, D1349) TO CENTECOW MISSION.				



# GAZETTE LGKZNG07-2021-MAY

**REGION: ALL** 

			• " N I I I OVER 000 / 144 /		
1)	Application Number: APP0129845	2)	Gazette Number: LGKZNG07-2021-MAY		
3)	Applicant: TH SOSIBO	4)	Applicant Address:		
	ID NO. 6109085466087 Association: BULWER & DONNYBROOK TAXI ASSOCIATION		P O BOX 115 BULWER		
	ASSOCIATION: BULWER & DUNNYBROOK TAXTASSOCIATION		3244		
5)	Existing Licence Holder: NOT APPLICABLE	6)	Existing Licence Holder Address:		
3)	ID NO. NOT APPLICABLE	0)	NOT APPLICABLE		
7)	Type of application: NEW OPERATING LICENCE	8)	Operating Licence Number: LGKZN0503000365		
1 '	2	,			
9)	Vehicle Type: MINIBUS TAXI	10)	1 X 9-16 (SEATED) + 0 (STANDING)		
11)	Region: SISONKE				
12.1	22068T22068T00051153 - CHARTER SERVICE				
	FROM BULWER TAXI ASSOCIATION TO POINT WITHIN THE PROVINCE OF KZN ONLY. NO PICKING UP OR SETTING DOWN OF PASSENGERS EN ROUTE.				
12.2	22068T22069U10051152 - CENTECOW MISSION TO IXOPO.				
	INBOUND FROM: CENTECOW MISSION ROUTE - PASSING: D1349, D1345, P427,MR8, MR23 TO IXOPO.				
	OUTBOUND: FROM: IXOPO ROUTE - PASSING: MR23, MR8,P427,D1345,D1349 TO CENTOCOW MISSION.				
12.3	22068T2100H300051144 - BULWER TO PIETERMARITZBURG.				
12.3	22006121000300051144 - BOLWEN TO PIETENWANTIZBONG.				
	INBOUND: FROM BULWER.				
	ROUTE: MR7, MOSES MABHIDA (EDENDALE) ROAD, LANGALIBALELE (LONGMARKET) STREET, RETIEF STREET, PIETERMARITZ STREET, HAVELOCK STREET TO BAVERSTOCK TAXI TERMINAL-OFF PINE/HAVELOCK (KPC0037).				
	, , ,				
	OUTBOUND: FROM BAVERSTOCK TAXI TERMINAL-OFF PINE/HAVELOCK (KPC0037). ROUTE -PASSING: HAVELOCK STREET, PINE STREET, MOSES MABHIDA (EDENDALE) ROAD, MR7 TO BULWER.				
12.4	2206SC2100H310051146 - CENTECOW TO PIETEMARITZBURG.	INDALL)	HOAD, WITH TO BOLWETT.		
12.4	22003021001010031140 - GENTEGOW TO FIETEWARITZBURG.				
	INBOUND: FROM CENTECOW MISSION.		0.15		
	ROUTE - PASSING: (D1349, D1345, P427, P422), MR7 MOSES MABHIDA (EDENDALE)ROAD,LANGALIBALELE (LONGMARKET) STREET, RETIEF STREET.PIETERMARITZ STREET.HAVELOCK STREET TO (DESTINATION): BAVERSTOCK TAXI TERMINAL- OFF PINE/HAVELOCK (KPC0037).				
	OUTBOUND: FROM BAVERSTOCK TAXI TERMINAL-OFF PINE/HAVELOCK (KPC0037).  ROUTE - PASSING: HAVELOCK STREET, PINE STREET, MOSES MABHIDA (EDENDALE) ROAD, MR7, (P422, P427, D1345, D1349) TO CENTECOW MISSION.				
	THOUTE - I AGGING, HAVELOOK STREET, FINE STREET, MOSES MADRIDA (EL	LINDALE	-, 110AD, WITT, (1 +22, F421, D1343, D1343) 10 OLIVIECOW WISSION.		



#### **GAZETTE**

**REGION: ALL** 

LGKZNG07-2021-MAY

1) Application Number: APP0129871

3) Applicant: NN HLOPHE ID NO. 7201225617080

Association: ZAMUKUTHULA TAXI ASSOCIATION

5) Existing Licence Holder: ES DLEZI ID NO. 7411285459089

7) Type of application: NORMAL TRANSFER

) Vehicle Type: MINIBUS

11) Region: UGU-OGWINI

2) Gazette Number: LGKZNG07-2021-MAY

4) Applicant Address: P.O BOX 13211 MEHLOMNYAMA ST FAITHS 4240

Existing Licence Holder Address: PO BOX 13211

PORT SHEPSTONE KWAZULU NATAL

4240

8) Operating Licence Number: LGKZN1003000658

10) 1 X 15 (SEATED) + 0 (STANDING)

12.1 2100HE2100HE00142971 - ASSISI TO PORT SHEPSTONE

FROM ASSISI TAXI RANK, TURN LEFT ONTO ST FAITHS ROAD PROCEED ALONG ST FAITHS ROAD TOWARDS PORT SHEPSTONE, TURN RIGHT ONTO BOSTON DRIFT ROAD CROSS UMZIMKHULU RIVER, TURN LEFT TO KOIN UMZIMKHULU SUGAR MILL ROAD TOWARDS PORT SHEPSTONE TAXI AN BACK.STOPPING POINTS:FROM ASSISI TAXI RANK MGOLOMI TURN LEFT ONTO ST FAITHS ROAD, PICKING UP AND DROPPING OF PASSENGERS IN THE FOLLOWING AREAS: ASSISI, MANGQUZUKA SCHOOL, KWAMAVUNGUZA, CHIEF ROAD, MPAKAMENI, KWA MCHUNU, VUSHABA, GREENSIDE ESILENGERI, MPONGWANE ZULU, STINI, SHESHISA, MAKHOWENI, TURN LEFT MASIDAWANE, LOUISIANA, THANELA, EBRIDGINI, ESIBHANANENI, EZIMBALINI, PORT SHEPSTONE, AN BACK.ALTERNATIVE: ASSISI TAXI RANK TO PORT SHEPSTONE VIA MARBURGFROM ASSISI TAXI RANK, TURN LEFT ONTO ST FAITHS ROAD PROCEED ALONG WITH ST FAITHS ROAD TOWARDS PORT SHEPSTONE, TUN RIGHT ONTO BOSTON DRIFT ACROSS UMZIMULU RIVER TURN RIGHT TO JOIN UMZIMKHULU SUGAR MILL ROAD TOWARDS MARBURG, TURN LEFT ONTO N2 MAIN HARING ROAD, PROCEED TOWARDS PORT SHEPSTONE, TURN LEFT PASS BYTE GARAGE, TAJ HOTEL, TURN LEFT ONTO PORT SHEPSTONE TAXI RANK AND BACK.STOPPING POINTS:FROM ASSISI TAXI RANK MODOMI TURN LEFT ONTO ST FAITHS ROAD, PICKING UP AND DROPPING OF PASSENGERS IN THE FOLLOWING AREAS: ASSISI, MANGQUZUKA SCHOOL, KWAMAVUNGUZA, CHIEF ROAD, MPAKAMENI, KWA MCHUNU, VUSHABA, GREENSIDE ESILENGENI, MPONGWANE ZULU, STINI, SHESHISA, MAKHOWENI, TURN LEFT MASIDAWANE, LOUISIANA, THANELA, EBRIDGINI, EMSHININI, EMTHINI, PROTEA PARK, MARBURG (TAXI RANK), BYTE GARAGE, MBANGO VALLEY, TAJ HOTEL, PORT SHEPSTONE TAXI RANK AND BACK.

# **GAZETTE**

LGKZNG07-2021-MAY **REGION: ALL** 

Applicant: NB MBAMBO 3) ID NO. 6311285418088

Association: ESHOWE & DISTRICT TAXI OWNERS ASS.

Existing Licence Holder: NOT APPLICABLE 5) **ID NO. NOT APPLICABLE** 

Type of application: NEW OPERATING LICENCE 7)

Vehicle Type: MINIBUS 9)

Region: UTHUNGULU 11)

Gazette Number: LGKZNG07-2021-MAY 2)

Applicant Address: 4) PO BOX 1268 ESHOWE 3815

**Existing Licence Holder Address:** NOT APPLICABLE 6)

Operating Licence Number: LKNKZN0144813 8)

1 X 14 (SEATED) + 0 (STANDING) 10)

12.1 22071T2206LS10052080 - ESHOWE TO DURBAN

> FROM ESHOWE TAXI RANK (NO.47) MAIN ROAD TURN RIGHT TO JOHN ROASS HIGHWAY TO R66, TURN RIGHT PASS GINGINDLOVU TO DOKODWENI PLAZA, N2 FREEWAY STRAIGHT TO MYOTI PLAZA PROCEED HERE WE USE TWO WAYS (DROP PASSENGERS) FIRST WAY: TURN LEFT TO BALLITO M17 TO M4, SECOND WAY PROCEED N2 TO TONGAAT PLAZA PASS AND TURN LEFT TO M80, PASS GATEWAY TO M4 TWO WAYS COME TOGETHER TO M4 PASS VIRGINIA AIRPORT PROCEED ALONG M4. TURN RIGHT TO ARGYLE ROAD TO MNGENI ROAD TURN LEFT DROP PASSENGERS TO DURBAN STATION PROCEED MNGENI ROAD, TURN RIGHT TO LEOPARD STREET DROP PASSENGERS ALL THE WAY TO BEREA STATION AND TURN BACK TO ALICE STREET TO MNGENI ROAD TO DURBAN LONG DISTANCE TAXI RANK (NO. 35) PICK PASSENGERS.

RETURN USE SAME AS PER FORWARD JOURNEY

12.2 22071T12059J10052082 - ESHOWE TO JOHANNESBURG

FROM ESHOWE TAXI RANK (NO.47) TURN LEFT TO OSBORN ROAD TURN RIGHT TO KANGELA STREET, TURN LEFT JOIN R66, PASS NKWALENI PROCEED R66, PROCEED R66 TO NDUNDULU MOUNTAIN PASS MELMOTH, TURN R34 TO VRYHEID DROP PASSENGERS, PROCEED PASS UTRECHT SET DOWN PASSENGERS IN NEWCASTLE GO STRAIGHT TO (T-JUNCTION) TURN RIGHT TO N11, VOLKSRUST TURN LEFT TO R543, STANDERTON PROCEED, TURN RIGHT TO R23 HIDLERBURG PASS GREYLENSTAND AND BALFOUR TURN RIGHT TO N3 FREEWAY, PROCEED AND TURN RIGHT RISSIK STREET, TURN RIGHT DEVELOUS, PROCEED TO SIZWE TAXI RANK, RETURN ALONG THE SAME ROUTE.

12.3 22071T2207XJ10052083 - ESHOWE TO EMPANGENI

ESHOWE TAXI RANK (NO.47), TURN LEFT OSBORN ROAD, TURN RIGHT TO KANGELA STREET, TURN LEFT JOIN R66, CROSS UMLALAZI BRIDGE, PROCEED R66, TURN RIGHT TO P230, TURN RIGHT TO P230 TO NQOLENI TO MHLATHUZE BRIDGE JOIN R34 OR R66, PASS NKWALENI, TURN RIGHT TO R34 PROCEED, DROP ALL THE WAY TO EMPANGENI TOWN MAIN ROAD, TURN LEFT TO BIYELA ROAD, TURN RIGHT TO BYRNE STREET, TURN RIGHT ONE. RANK, DROP PASSENGERS PICK SOME PASSENGERS, TURN BACK TO BYRNE STREET, TO BIYELA ROAD TO EMPANGENI TAXI RANK (A.RANK), RETURN USE SAME AS PER FORWARD JOURNEY, DROP PASSENGERS ALL ALONG THE WAY R34 TO R66 TO ESHOWE.

12.4 22071T22071P00052084 - ESHOWE TO GINGINDI OVU

FROM ESHOWE TAXI RANK (NO.47) MAIN ROAD, TURN RIGHT TO JOHN ROSS HIGHWAY TO R66, PICK AND DROP PASSENGERS. ALL THE WAY TO GINGINDLOVU TAXI RANK, RETURN USE THE SAME AS PER FORWARD JOURNEY, DROP PASSENGERS ALL THE WAY TO ESHOWE.

12.5 22071T2206WA10052085 - ESHOWE TO MANDINI

FROM ESHOWE TAXI RANK (NO.47) MAIN ROAD, TURN RIGHT TO JOHN ROASS HIGHWAY TO R66, TURN RIGHT PASS GINGINDLOVU, TURN RIGHT R102, TURN RIGHT P224, PASS AMATIKULU MILL, PASS INYONI, PASS ISITHEBE INDUSTRIAL AREA, ENTER SUNDUMBILI TOWNSHIP TUN RIGHT TO SUNDUMBILI TAXI RANK, RETURN USE THE SAME AS PER FORWARD JOURNEY PICK AND DROP PASSENGERS ALL THE WAY TO ESHOWE.

12.6 22071T2206Y410052087 - ESHOWE TO MELMOTH

FROM ESHOWE TAXI RANK (NO.47) TO MAIN ROAD TO OSBORN ROAD, TURN RIGHT TO KANGELA STREET, TURN LEFT JOIN R66, PASS NKWALENI PROCEED R66, DROP PASSENGERS ALL THE WAY R66, TURN RIGHT TO VICTORIA STREET, TO ENTER MELMOTH TOWN, TURN LEFT TO MELMOTH RANK, RETURN USE SAME AS PER FORWARD JOURNEY, DROP PASSENGERS ALL THE WAY TO ESHOWE.

2207-172207EP10052088 - ESHOWE TO NKANDLA :FROM ESHOWE TAXI RANK (NO.47),TURN LEFT TO OSBORN ROAD, TURN RIGHT TO KANGELA STREET, TURN LEFT JOIN R66,PASS NKWALENI PROCEED R66,PASS MELMOTH TOWN AND TURN RIGHT TO R68,STRAIGHT TO NKANDLA TAXI RANK (PICK UP PASSENGERS),RETURN USE SAME AS FORWARD JOURNEY. ESHOWE TO NKANDLA (2)FROM ESHOWE TAXI RANK (NO.47) TO MAIN ROAD TO OSBORN ROAD, TURN LEFT TO KANGELA STREET, TO P50-1 PASS NTUMENI PROCEED P50-1 PROCEED TO NKANDLA TAXI RANK, PICK PASSENGERS, RETURN USING THE SAME ROUTE AS FORWARD JOURNEY 12.7

ESHOWE - NONGOMA,22071T22076I10052089,KZNBRCEMP0000761

ESHOWE - NONGOMA,220/11/220/6/1005/2089,KZNBHCEMP0000761
ROUTE 8.

ESHOWE TO NONGOMA: FROM ESHOWE TAXI RANK (NO.47), TURN LEFT TO OSBORNE ROAD, TURN RIGHT TO KANGELA STREET, TURN LEFT JOIN
R66, PASS NKWALENI PROCEED R66, PROCEED R66 TO NDUNDULU MOUNTAIN, PASS MELMOTH, PROCEED R66, TURN RIGHT TO ULUNDI DROP
SOME PASSENGERS, GO BACK TO R66, PROCEED TO NONGOMA TAXI RANK, RETURN FROM NONGOMA TAXI RANK TO R66, DROP PASSENGERS ALL
THE WAY R66 TO ESHOWE.

ESHOWE - STANGER,22071T22027Q10052090,KZNBRCEMP0000762

ROUTE 9.

ROUTE 9.

ESHOWE TO STANGER: FROM ESHOWE TAXI RANK (NO.47) MAIN ROAD, TURN RIGHT TO JOHN ROSS HIGHWAY TO R66, TURN RIGHT PASS
GINGINDLOVU, TURN RIGHT R102, PROCEED TO NEW GUELDERLAND TO STANGER, TURN RIGHT TO R74, TURN LEFT TO KING SHAKA ROAD, TURN
RIGHT TO KWADUKUZA TAXI RANK, PICK UP PASSENGERS, RETURN USE THE SAME AS PER FORWARD JOURNEY, DROP PASSENGERS ALL THE WAY TO ESHOWE

ESHOWE - MBONGOLWANE,22071T22071T00052091,KZNBRCEMP0000764

ROUTE 10.
ESHOWE TO MBONGOLWANE FROM ESHOWE TAXI RANK (NO.47) TO MAIN ROAD, TURN LEFT TO OSBORN ROAD, TURN RIGHT TO KANGELA STREET TO P50-1 NTUMENI, TURN LETT TO P218, PROCEED TO MBONGOLWANE HOSPITAL AND MBONGOLWANE POLICE STATION, RETURN USING THE SAME ROUTE AS PER FORWARD JOURNEY AND DROP PASSENGERS ESHOWE - ZIQWAQWENI,22071T22071T00052092,KZNBRCEMP0000765 ROUTE 11.

ROUTE 11.

ESHOWE TO ZIQWAQWENI: FROM ESHOWE TAXI RANK (NO.47) TO MAIN ROAD TO OSBORN ROAD, TURN RIGHT TO KANGELA STREET, JOIN R66,
TURN LEFT, CROSS UMLALAZI BRIDGE AND TURN LEFT TO IZIQWAQ WENI AREA, RETURN USING THE SAME AS PER FORWARD JOURNEY, DROP
PASSENGERS ALL THE WAY TO ESHOWE

ESHOWE - LINDELA,22071T22071T00052093,KZNBRCEMP0000766

**BOUTF 12** 

ESHOWE TO LINDELA :FROM ESHOWE TAXI RANK (NO.47) TO MAIN ROAD TO OSBORN ROAD, TURN LEFT TO KANGELA STREET, TO P50-1 PASS NTUMENI PROCEED P50-1 NKANDLA WAY, TURN LEFT TO P15 LINDELA AREA, RETURN USING THE SAME ROUTE AS PER FORWARD JOURNEY, DROP PASSENGERS ALL THE WAY TO ESHOWE.



## GAZETTE LGKZNG07-2021-MAY

**REGION: ALL** 

12.8	22071T22076I10052089 - ESHOWE TO NONGOMA			
	8. FROM ESHOWE TAXI RANK (NO.47), TURN LEFT TO OSBORNE ROAD, TURN RIGHT TO KANGELA STREET, TURN LEFT JOIN R66, PASS NKWALENI PROCEED R66, PROCEED R66 TO NDUNDULU MOUNTAIN, PASS MELMOTH, PROCEED R66, TURN RIGHT TO ULUNDI DROP SOME PASSENGERS, GO BACK TO R66, PROCEED TO NONGOMA TAXI RANK, RETURN FROM NONGOMA TAXI RANK TO R66, DROP PASSENGERS ALL THE WAY R66 TO ESHOWE.			
12.9	22071T22027Q10052090 - ESHOWE TO STANGER			
	FROM ESHOWE TAXI RANK (NO.47) MAIN ROAD, TURN RIGHT TO JOHN ROSS HIGHWAY TO R66, TURN RIGHT PASS GINGINDLOVU, TURN RIGHT R102, PROCEED TO NEW GUELDERLAND TO STANGER, TURN RIGHT TO R74, TURN LEFT TO KING SHAKA ROAD, TURN RIGHT TO KWADUKUZA TAXI RANK, PICK UP PASSENGERS, RETURN USE THE SAME AS PER FORWARD JOURNEY, DROP PASSENGERS ALL THE WAY TO ESHOWE.			
12.10	22071T22071T00052092 - ESHOWE TO ZIQWAQWENI			
	FROM ESHOWE TAXI RANK (NO.47) TO MAIN ROAD TO OSBORN ROAD, TURN RIGHT TO KANGELA STREET, JOIN R66, TURN LEFT, CROSS UMLALAZI BRIDGE AND TURN LEFT TO IZIQWAQWENI AREA, RETURN USING THE SAME AS PER FORWARD JOURNEY, DROP PASSENGERS ALL THE WAY TO ESHOWE.			
12.11	22071T22071T00052093 - ESHOWE TO LINDELA			
	FROM ESHOWE TAXI RANK (NO.47) TO MAIN ROAD TO OSBORN ROAD, TURN LEFT TO KANGELA STREET, TO P50-1 PASS NTUMENI PROCEED P50-1 NKANDLA WAY, TURN LEFT TO P15 LINDELA AREA, RETURN USING THE SAME ROUTE AS PER FORWARD JOURNEY, DROP PASSENGERS ALL THE WAY TO ESHOWE.			
12.12	22071T220B4E00164282 - ESHOWE TO MAQHWAKAZI.			
	FROM ESHOWE TAXI RANK (NO.47) TO OLD MAIN ROAD, TURN LEFT TO OSBORNE ROAD, TURN RIGHT TO KANGELA STREET. TURN LEFT TO R66 CROSS UMLALAZI BRIDGE, TURN RIGHT TO P230 GO STRAIGHT TO MAQHWAKAZI AREA, RETURN USE SAME AS PER FORWARD JOURNEY PICK AND DROP PASSENGERS.			
12.13	22071T2206YH10164284 - ESHOWE TO ULUNDI			
	FROM ESHOWE TAXI RANK(NO.47) TURN LEFT TO OSBORNE ROAD, TURN LEFT TO KANGELA STREET. TURN LEFT TO JOIN R66 TO NDUNDULU MOUNTAIN PASS MELMOTH. PROCEED WITH R66, TURN RIGHT TO P52/R66 AND GO STRAIGHT, TURN RIGHT TO PRINCESS MAGOGO STREET TO ULUNDI TAXI RANK, RETURN USING THE SAME AS PER FORWARD JOURNEY, PICK AND DROP PASSENGERS AL THE WAY TO ESHOWE.			
12.14	22071T220B4F00164285 - ESHOWE TO NKWALINI.			
	FROM ESHOWE TAXI RANK (NO.47) TO OLD MAIN ROAD TURN LEFT TO OSBORNE ROAD. TURN RIGHT TO KANGELA STREET. TURN LEFT TO R66 CROSS UMLALAZI BRIDGE, PICK AND DROP ALL THE WAY TO NKWALINI STORE. RETURN USING THE SAME AS PER FORWARD JOURNEY.			
12.15	22071T2207J510164287 - ESHOWE TO VRYHEID.			
	FROM ESHOWE TAXI RANK (NO.47) TURN LEFT TO OSBORN ROAD. TURN RIGHT TO KANGELA STREET. TURN LEFT AND JOIN R66 PASS NKWALINI PROCEED WITH R66, PASS MELMOTH TOWN AND GO STRAIGHT WITH R66 BECOMING R34. TURN RIGHT TO SCRATCH CRESCENT ROAD TO VRYHEID TAXI RANK TO DROP AND PICK PASSENGERS. RETURN USING AS PER FORWARD JOURNEY.			
12.16	22071T220B4G00164288 - ESHOWE TO STILO.			
	FROM ESHOWE TAXI RANK(NO.47) TO MAIN ROAD, TURN LEFT TO OSBORN ROAD, TURN LEFT TO KANGELA STREET TO P50-1 NTUMENI, TURN LEFT TO P218 AND PROCEED TO MBONGOLWANE HOSPITAL & POLICE STATION, PASS MBONGOLWANE HOSPITAL & POLICE STATION, TURN RIGHT TO D1544 AND PROCEED TO STILO ,DROP & PICK PASSENGERS AND RETURN USING THE SAME ROUTE AS PER FORWARD JOURNEY.			
12.17	22071T2207GY10164289 - ESHOWE TO NQUTU.			
	FROM ESHOWE TAXI RANK (NO.47) TO OLD MAIN ROAD, TURN LEFT TO OSBORNE ROAD, TURN RIGHT TO KANGELA ROAD, TURN LEFT TO R66 CROSS UMLALAZI BRIDGE AND PROCEED STRAIGHT TO PASS NKWALINI, PROCEED WITH MELMOTH ROAD TO PASS MELMOTH TOWN, TURN RIGHT TO R68 NKANDLA ROAD, GO STRAIGHT AND TURN RIGHT TO PROCEED WITH BABANANGO ROAD, TURN LEFT TO R58 DUNDEE ROAD AND GO STRAIGHT, PROCEED TO NQUTU TOWN, NQUTU TAXI RANK),DROP AND PICK PASSENGERS ,RETURN USING THE SAME ROUTE AS PER FORWARD JOURNEY.			



# **GAZETTE**

LGKZNG07-2021-MAY REGION: ALL

	1 TOVINGE OF TAVALAIA-TAILAI					
1)	Application Number: APP0129907	2)	Gazette Number: LGKZNG07-2021-MAY			
3)	Applicant: CM MBHELE ID NO. 6303125518086 Association: AMANGWE-BHEKUZULU TAXI ASSOCIATION	4)	Applicant Address: PO BOX 1678 ESTCOURT			
			3310			
5)	Existing Licence Holder: T A MBELE ID NO. 3909300226080	6)	Existing Licence Holder Address: P O BOX 1678 ESTCOURT KWAZULU-NATAL 3310			
7)	Type of application: NORMAL TRANSFER	8)	Operating Licence Number: LGKZN0303000299			
9)	Vehicle Type: MINIBUS	10)	1 X 15 (SEATED) + 0 (STANDING)			
11)	Region: UTHUKELA					
12.1	2001A12202EN10053929 - LOSKOP - ESTCOURT FROM AMANGWE TAXI RANK, LOSKOP ROAD P10 VIA VOVAY ROAD A1308, GONGO ROADA1307, EMANGWENI ROAD L468, NKOMOKAZINI ROAD D1252. MOTEL A1310 NKOMAKAZINI VIA BLOSE D1252, MJWAELI & MOYENI D214, DLANGALAIA STORE, CHOTHWANE PRIMARY SCHOOL, MDUNTSHINI, BONKUHLE HIGH SCHOOL, BATA CO GO TO KWAMDAKANE, LINDOKUHLE STORE, JAFTA STORE, MAYISELA BOTTLE STORE GO TO P10 TOBROOMCLIFFE TO ALEXANDR STREET INTO TAXI RANK. FROM ESTCOURT TOWN PICK UP AT TAXI RANK , ALEXANDRA STREET, JOIN P10 TO MAYISEIA BOTTLE STORE OFF LOADING AND PICKING UP AT JAFTA STORE, LINDOKUHLE, BATA CO, JOINP214 MOYENI, BONOKUHLE, MJWAYELI, DLANGALALA STORE, CHOTHWANE PRIMARY SCHOOL TO AMANGWE TAXI RANK					
12.2	2202EN2202EN00053932 - CHARTER SERVICE					
	FROM AMANGWE TAXI RANK TO POINTS WITHIN THE PROVINCE OF KZN	ONLY. NO	PICKING UP OR SETTING DOWN OF PASSENGERS EN ROUTE.			
12.3	2202EN2202EN00053909 - LOSKOP TO EMMAUS					
	FROM AMANGWE TRIBAL COURT (TAXI RANK), TAKE LEFT TO P10, LOADING AND OFFLOADING PASSENGERS, PROCEED STRAIGHT UNTIL TAKE LEFT TO EMMAUS HOSPITAL, OFFLOADING ONLY, TAKE RIGHT TO EMMAUS TAXI RANK, OFFLOADING, LOADING PASSENGERS AND RETURN, FROM EMMAUS TAKE P1752, TURN RIGHT TO P10, STRAIGHT TO AMANGWE TRIBAL COURT TAXI RANK.					
12.4	2202EN2202EN00053916 - MNGONYANE TO ESTCOURT					
	FROM MNGONYAMENI PASS KWAMAQWE TURN RIGHT TO JOIN D1282, PICK UP AT MADIPHIRI, BUTHELEZI GARAGE, MGANGENI AND OFF LOAD AT BATA SHOE COMPANY, LINDOHUHLE STORE, JAFTER STORE, ROSEDALE DRYCOAT , TESION, MERLY JOIN BROOMDIFF ROAD TO ALEXANDRA STREET AND ENTER ESTCOURT TAXI RANK AND RETURN ALONG THE SAME ROUTE.					
12.5	2001A12202EN10053928 - LOSKOP TO DRAKENSBURG SUN					
	FROM APPROVED TAXI RANK IN TRIBAL COURT TURN LEFT TO JOIN D128 MJUREYELI PRIMARY SCHOOL, BHENGU STORE AND TURN LEFT TO JOIN TURN RIGHT TO JOIN SOUTHERN SUN ROAD.					
12.6	2202EN2202EN00053917 - NGONYAMENI TO ESTCOURT					
	FROM NGONYAMENI TAKE D1252, TURN LEFT TO VOVAYI ROAD, LOADING PASSENGERS AT KWAMTHEMBU STORE, MNGUNI STORE, PASS MAYISEL BOTTLE STORE, TURN RIGHT TO P10, OFFLOADING PASSENGERS, PASS BATA SHOE COMPANY, LINDOKUHLE STORE, JAFTER STORE, ROSEDALE, DRYCOTT, TENSION, MORLEGH, JOIN BROOMCLIFF ROAD TO ALEXANDRA STREET TOWARDS TAXI RANK, OFFLOADING, LOADING PASSENGERS AN RETURN ALONG THE SAME ROUTE.					
12.7	2001A12202EN10053912 - DRYCOTT TO ESTCOURT					
	FROM DRYCOTT TAKE P28, KWA NATHAM, TURN RIGHT D75 COTINA, PICK UP PASSENGERS AND OFF LOADING PASSENGERS AT TATAZELA HIGH SCHOOL, CLINIC, TURN RIGHT JOIN P28, SKHAKHANE STORE, BHEKUZULU PRIMARY SCHOOL, JOIN LOMODE ROAD 1384/5, PICK UP PASSENGERS A KWAMKHWANAZI STORE, NEW CANAAN SCHOOL, PASS ROSEDALE, TURN LEFT JOIN P10, PICK UP AT DRYCOTT STORE, EMKHUNJINI AND TENSION. TURN RIGHT TO MAHLUBI HIGH SCHOOL, LOADING AND OFF-LOADING PASSENGERS, TURN BACK TO P10, TURN RIGHT TO JOIN BHONDWE EPHANGWENI AND BACK JOIN P10, AGAIN LOADING AT ENNERSDALE, TURN RIGHT TO SATABANE STORE, LOADING AND OFF-LOADING PASSENGERS, TURN TO P10, MOORLEIGH, JOIN BROOMCLIFF ROAD, TONGAAT MASONITE, TURN RIGHT, JOIN ALEXANDRA STREET, TURN RIGHT TO HARDING STREET TO ESTCOURT HOSPITAL, TURN TO ESTCOURT TAXI RANK, PICK UP PASSENGERS AND LOADING PASSENGERS.					
	FROM ESTCOURT TAXI RANK TURN LEFT TO ALEXANDRA STREET, JOIN BROOMCLIFFE ROAD, TURN RIGHT TO JOIN P10, NO PICKING UP PASSENEGSR AT MOERIGH, TENSION, DRYCOTT (CONDITION 3 TO APPLY)					
12.8	2001A12202DH10053910 - LOSKOP TO LADYSMITH					
	FROM AMANGWE TRIBAL COURT (TAXI RANK), TAKE LEFT JOIN P10, PRO (WINTERTON), TURN RIGHT STRAIGHT TO LADYSMITH, OFFLOADING PAS SPRINGFIELD, JOIN R600, PROCEED TO P10, TURN RIGHT TO AMANGWE PASSENGERS.	SSENGERS	, LOADING AND RETURN, STRAIGHT TO WINTERTON, TAKE			
12.9	2001A12202ER10053911 - LOSKOP TO BERGVILLE					
	FROM AMANGWE TRIBAL COURT (TAXI RANK), TAKE LEFT JOIN P10, LOADING AND TURN RIGHT TO R600, STRAIGHT PASS WINTERTON, NO LOADING PASSENGERS, STRAIGHT TO BERGVILLE TAXI RANK, OFFLOADING PASSENGERS.					
	RESTRICTION.					
	FROM BERGVILLE, NO LOADING PASSENGERS, TAKE SPRINGFIELD ROAD TO WINTERTON, BACK TO R600, TURN LEFT TO P10 BACK TO AMANGWE TRIBAL COURT (TAXI RANK).					
12.10	2202EN2202EN00053913 - WHITE MOUNTAIN POLICE STATION TO ESCOU	RT				
	FROM WHITE MOUNTAIN POLICE STATION, TAKE P28, LOADING PASSENG SCHOOL, TURN RIGHT TO P10 TENSION, MORLEGH, JOIN BROOM CLIFF FPASSENGERS AND RETURN.					
12.11	2001A12202EF00053914 - LOSKOP TO WINTERTON	2001A12202EF00053914 - LOSKOP TO WINTERTON				
FROM AMANGWE TRIBAL COURT (TAXI RANK), TAKE LEFT JOIN P10, LOADING AND OFF LOADING, TURN RIGHT TO R600, STRAIGHT TO LOADING AND OFFLOADING, LOADING AT WINTERTON AND RETURN ALONG THE SAME ROUTE.						



## GAZETTE LGKZNG07-2021-MAY

**REGION: ALL** 

	Province of KwaZulu-Natal REGION: ALL		
12.12	2202EN2202EN00053915 - NKOMOKAZINI TO ESCOURT		
	FROM NKOMOKAZINI TAKE MOTEL ROAD, TURN LEFT TO P10, OFFLOADING PASSENGERS, BATA SHOE COMPANY, LINDOKUHLE STORE, JAFTER STORE, ROSEDALE, DRYCOTT, TENSION, MORLEGH, JOIN BROOMCLIFF ROAD TO ALEXANDRA STREET TOWARDS TAXI RANK, OFFLOADING, LOADING PASSENGERS AND RETURN ALONG THE SAME ROUTE.		
12.13	2001A12202EN10053918 - ROSEDALE TO ESTCOURT		
	FROM ROSEDALE LOADING PASSENGERS, TURN RIGHT TO P10, PASS DRYCOTT, TENSION, MORLEGH, JOIN BROOMCLIFF ROAD TO ALEXANDRA STREET TOWARDS TAXI RANK, OFFLOADING, LOADING PASSENGERS AND RETURN ALONG THE SAME ROUTE.		
12.14	2202EN2202EN00053919 - KWAVALA TO ESTCOURT		
	FROM KWAVALA, MANDABENI, MADIPHINI, TURN RIGHT TO JOIN D1252, BUTHELEZI GARAGE, PICK UP PASSENGERS AND LOADING TURN RIGHT JOIN P10, OFFLOADING PASSENGERS, NO LOADING PASSENGERS AT BATA SHOE COMPANY, LINDOKUHLE STORE, JAFTER STORE, ROSEDALE, DRYCOTT TENSION, MORLEGH, JOIN BROOMCLIFF ROAD TO ALEXANDRA STREET TOWARDS TAXI RANK, OFFLOADING, LOADING PASSENGERS AND RETURN ALONG THE SAME ROUTE.		
12.15	2202EN2202EN00053920 - MADOLOBHENI TO ESTCOURT		
	FROM MADOLOBHENI TAKE D1252, DLOTSHENI, MZONZWOANE, SIMANGAMEHLO, LOADING PASSENGERS THERE, PASS HADEBE STORE, MAGQAWE, MYANGWENI, EMADOLOBHENI, KWAVAL, MANDABENI, MADIPHINI, TURN RIGHT TO JOIN D1252, BUTHELEZI GARAGE, PICK UP PASSENGERS AND LOADING TURN RIGHT JOIN P10, OFFLOADING PASSENGERS, NO LOADING PIASSENGERS AT BATA SHOE COMPANY, LINDOKUHLE STORE, JAFTEER STORE, ROSEDALE, DRYCOTT, TENSION, MORLEGH, JOIN BROOMCLIFF ROAD TO ALEXANDRA STREET TOWARDS TAXI RANK, OFFLOADING, LOADING PASSENGERS AND RETURN ALONG THE SAME ROUTE.		
12.16	2202EN2202EN00053921 - MANDEBENI TO ESTCOURT		
	FROM MANDABENI, MADIPHINI, TURN RIGHT TO JOIN D1252, BUTHELEZI GARAGE, PICK UP AND LOADING PASSENGERS, TURN RIGHT JOIN P10, OFFLOADING PASSENGERS, NO LOADING PASSENGERS AT BATA SHOE COMPANY, LINDOKUHLE STORE, JAFTER STORE, ROSEDALE, DRYCOTT, TENSION, MERLEGH, JOIN BROOMCLIFF ROAD TO ALEXANDRA STREET TOWARDS TAXI RANK OFFLOADING, LOADING PASSENGERS AND RETURN AND RETURN ALONG THE SAME ROUTE.		
12.17	2202EN2202EN00053922 - MAKEKENI TO ESTCOURT		
	FROM MAKEKENI TO MADIPHINI, TURN RIGHT TO JOIN D1252, BUTHELEZI GARAGE, PICK UP PASSENGERS AND LOADING PASSENGERS, TURN RIGHT JOIN P10, OFFLOADING PASSENGERS, NO LOADING PASSENGERS AT BATA SHOE COMPANY, LINDOKUHLE STORE, JAFTER STORE, ROSEDALE, DRYCOTT, TENSION, MORLEGH, JOIN BROOMCLIFF ROAD TO ALEXANDRA STREET TOWARDS TAXI RANK, OFFLOADING, LOADING PASSENGERS AND RETURN AND RETURN ALONG THE SAME ROUTE.		
12.18	2202EN2202EN00053923 - NGODINI TO ESTCOURT		
	FROM NGODINI TO MAKEKENI TO MADIPHINI, TURN RIGHT TO JOIN D1252, BUTHELEZI GARAGE, PICK UP PASSENGERS AND LOADING PASSENGERS, TURN RIGHT JOIN P10, OFFLOADING PASSENGERS, NO LOADING PASSENGERS AT BATA SHOE COMPANY, LINDOKUHLE STORE, JAFTER STORE, ROSEDALE, DRYCOTT, TENSION, MORLEGH, JOIN BROOMCLIFF ROAD TO ALEXANDRA STREET TOWARDS TAXI RANK, OFFLOADING, LOADING PASSENGERS AND RETURN.		
	FROM ESTCOURT TAXI RANK, TURN LEFT TO ALEXANDRA STREET, JOIN BROOMCLIFF ROAD, TURN RIGHT JOIN P10, NO PICKING PASSENGERS AT MOERIGH, TENSION, DRYCOTT, ROSEDALE, JAPHTAR STORE, BATA SHOE COMPANY, TURN LEFT JOIN D1252, PICK UP PASSENGERS AND OFFLOADING PASSENGERS AT KWABUTHELEZI STORE, MADIPHINI TO NGODINI. (TO PROVIDE A RANK PERMIT)		
12.19	2202EN2202EN00053924 - NYEZANE TO ESTCOURT		
	FROM NYEZANE TAKE D1252 TO MADIPHINI, TURN RIGHT TO JOIN D1252, BUTHELEZI GARAGE, LOADING PASSENGERS, TURN RIGHT JOIN P10, OFFLOADING PASSENGERS, NO LOADING PASSENGERS AT BATA SHOE COMPANY, LINDOKUHLE STORE, JAFTER, STORE, ROSEDALE, DRYCOTT, TENSION, MORLEGH, JOIN BROOMCLIFF ROAD TO ALEXANDRA STREET TOWARDS TAXI RANK OFFLOADING, LOADING PASSENGERS AND RETURN ALONG THE SAME ROUTE.		
12.20	2202EN2202EN00053925 - MQEDANDABA TO ESTCOURT		
	FROM MQEDANDABA TAKE MOTEL ROAD, LOADING PASSENGERS THERE, JOIN P10, PASS DLANGALALA STORE, MDUNTSHINI, MJWAYELI, BHENGU STORE, SAVEMORE, CLINIC, BATA SHOE COMPANY, KWAMDAKANE, LOSKOP POLICE STATION, LINDOKUHLE STORE, JAFTER STORE, ROSEDALE, DRYCOTT, TENSION, MORLEGH JOIN BROOMCLIFF ROAD TO ALEXANDRA STREET TOWARDS TAXI RANK, OFFLOADING, LOADING AND RETURN ALONG THE SAME ROUTE.		
	RETURN.		
	FROM ESTCOURT TAXI RANK, TURN LEFT TO ALEXANDRA STREET, JOIN BROOMCLIFFE ROAD, TURN RIGHT P10, NO PICKING PASSENGERS AT MOERIGH, TENSION, DRYCOTT, PICK UP PASSENGERS AT ROSEDALE, JAPHTAR STORE, TURN RIGHT TO MQEDANDABA.		
12.21	2202EN2202EN00053926 - TATANE TO ESTCOURT		
	FROM TATANE TAKE ROAD P10 TO ESTCOURT LOADING PASSENGERS AT AMANGWE TAXI RANK, PASS BATA SHOE COMPANY, ALONG THE WAY, PASS LINDOKUHLE STORE, JAFTER STORE, ROSEDALE, NO LOADING PASSENGERS AT DRYCOTT, TENSION, MORLEGH, JOIN BROOMCLIFF ROAD TO ALEXANDRA STREET TOWARDS TAXI RANK, OFFLOADING, LOADING PASSENGERS.		
	RETURN.		
	FROM ESTCOURT TAXI RANK, TURN LEFT TO ALEXANDRA STREET, JOIN BROOMCLIFFE ROAD, TURN RIGHT JOIN P10, NO PICKING UP PASSENGERS AT MOERIGHT, TENSION, DRYCOTT, PICK UP PASSENGERS AT ROSEDALE, JAPTHAR STORE, BATA SHOE COMPANY, STRAIGHT TO AMANGWE TRIBAL COURT TAXI RANK.		
12.22	2001A12202EN10053927 - LOSKOP TO ESTCOURT		
	FROM DLANGALALA STORE LOSKOP MDUTSHINI JOIN D214 MJWAYELI PRIMARY SCHOOL BHENGU STORE. SAVE MOR STORE, CLINIC JOIN P10 LOADING, BATA SHOE CO. KWAMDAKANE, LOSKOP POLICE STATION, LINDOKUHLE DRYCOTT STORE OFF – LOADING TENISIN MOONILIEGH TURN LEFT JOIN BROOMCLIFF ROAD, TONGAAT, MASONITE TURN RIGHT JOIN ALEXANDRA STREET TURN RIGHT COME TO ESTCOURT.		
	FROM ESTCOURT TAXI RANK TURN LEFT TO PHILIP STREET AND TURN RIGHT TO LOSKOP ROAD P10 TO AMANGWE TAXI RANK AND RETURN.		
12.23	2202EN2202EN00053930 - MYANGWENI TO ESTCOURT		

FROM AMANGWE TAXI RANK VIA D1252 MYANGWENI, SLIMANGAMEHLO, EMADOLOBHENI, MFOLOMA, NYAMAMBI, MANDABENI, NGODINI OFF LOADING AT LOSKOP AT THE P10 NO LOADING GO TO ESTCOURT TAXI RANK VIA BROOMCLIFF ROAD TO ALEXANDRA STREET INTO TAXI RANK.



1)	Application Number: APP0101076	2)	Gazette Number: LGKZNG08-2021-JUN	
3)	Applicant: ZW JILI ID NO. 6202185559081 Association: HIGHFLATS TAXI ASSOCIATION	4)	Applicant Address: P O BOX 282 HIGFLATS KWA-ZULU NATAL 3306	
5)	Existing Licence Holder: NOT APPLICABLE ID NO. NOT APPLICABLE		Existing Licence Holder Address: NOT APPLICABLE	
7)	Type of application: NEW OPERATING LICENCE	8)	Operating Licence Number: NOTAVAILABLE	
9)	Vehicle Type: MINIBUS	10)	1 X 13 (SEATED) + 0 (STANDING)	
11)	Region: SISONKE			
12.1	12.1 2100HE21004R10048948 - HIGHFLATS TO DURBAN FROM HIGHFLATS TAXI RANK, TURN LEFT INTO R612 AND PROCEED TO PARK RYNIE, LEFT INTO N2 AND PROCEED TO DURBAN, ENTERING ALONG THE (M4) SOUTHERN FREEWAY, TURN LEFT INTO MOORE ROAD AND PROCEED TO RANK 100A IN SYDNEY ROAD AND RETURN TO ITAXI RANK AS FOLLOWS:			
	FROM SYDNEY ROAD TAXI RANK, RIGHT INTO CANBERRA ROAD OR MC DO IN THE OPPOSITE DIRECTION TO HIGHFLATS TAXI RANK.	RRA ROAD OR MC DONALD ROAD, RIGHT INTO GALE STREET AND PROCEED AS PER ROUTE 1 NK.		
	INBOUND ROUTE SAME AS ROUTE 1 UP TO M4 THEN: LEFT INTO SMITH STREET OR LEFT INTO MOORE ROAD, RIGHT INTO WARWICK AVENUE, LEFT INTO I AND PROCEED TO ETNA ROAD TAXI RANK, AND RETURN SUBSTANTIALLY ALONG THE SAME ROUTES TO HIGHFLATS.			
12.2	2100HE2100H310048949 - HIGHFLATS TO PIETERMARITZBURG FROM HIGH FLATS TAXI RANK, RIGHT INTO AND ALONG R612, TURN RIGHT INTO R56 AND PROCEED TO PORT SHEPSTONE ROAD TAXI RANK IN RICHMOND AND RETURN TO R56 AND PROCEED TO PIETERMARITZBURG, ENTERING PIETERMARITZBURG ALONG RICHMOND ROAD, ALEXANDRA ROAD, LEFT INTO COMMERCIAL ROAD, RIGHT INTO LONGMARKET STREET, LEFT INTO OLD MARKET TAXI RANK AND RETURN ALONG LONGMARKET STREET, RIGHT INTO BOSCHOFF STREET, RIGHT INTO LOOP STREET, LEFT INTO COMMERCIAL ROAD AND RETURN TO HIGHFLATS ALONG THE SAM ROUTE IN THE OPPOSITE DIRECTION.			
12.3	2100HE22066O10048951 - HIGHFLATS TO UMZINTO			
	FROM HIGHFLATS TAXI RANK, TURNS LEFT INTO R612 AND PROCEED TO U	MZINTO	TAXI RANK AND RETURN ALONG THE SAME ROUTE.	
12.4	2100HE22066O10048952 - HIGHFLATS TO HLOKOZI FROM HIGHFLATS TAXI RANK INTO R612, TURN INTO AND ALONG P73 TO HLOKOZI TAXI RANK AND RETURN ALONG THE SAME ROUTE.			
12.5	2100HE22066V10048953 - HIGHFLATS TO ST FAITHS.			
	FROM HIGHFLATS TAXI RANK TO ST FAITHS TAXI RANK ALONG P68 AND RETURN.			
12.6	2100HE22069U10048950 - HIGHFLATS TO IXOPO FROM HIGHFLATS TAXI RANK INTO ALONG R612 TO IXOPO, LEFT INTO MAIN STREET TO THE IXOPO TAXI RANK IN MAIN STREET AND RETURN TO HIGHFLATS TAXI RANK ALONG THE SAME ROUTE.			
12.7	KZPRERC2750333 - HIGHFLATS TO ENDWEBU			
	FROM HIGHFLATS TAXI RANK TURN LEFT INTO R612 AND TURN RIGHT INTO HOLDING AREA PICKING AND DROPPING PASSENGERS ALONG THE ROUTE			



## **GAZETTE**

LGKZNG08-2021-JUN **REGION: ALL** 

1) Application Number: APP0105822

Applicant: XS NTULI 3) ID NO. 9408025874088

Association: KWA-MASHU TAXI OWNERS ASSOCIATION

Existing Licence Holder: JB NTULI ID NO. 6608025386081 5)

Gazette Number: LGKZNG08-2021-JUN 2)

Applicant Address: 4) B51 VEZI ROAD OVERSPILL INANDA

4359

Existing Licence Holder Address: K 644 NTAKA ROAD 6)

KWAMASHU DURBAN KWA-ZULU NATAL 4359

Type of application: DECEASED TRANSFER AND NEW OPERATING LICENCE 7)

Vehicle Type: MINIBUS TAXI

Region: GREATER NORTH 11)

Operating Licence Number: LKNKZN016514 8)

10) 1 X 9-16 (SEATED) + 0 (STANDING)

12.1 2206UW21004R00048158 - KWA-MASHU TOWNSHIP TO DURBAN

FROM KWA-MASHU TAXI RANK, INTO MALANDELA ROAD, INTO INANDA ROAD, INTO INANDA HIGHWAY, RIGHT INTO N2, INTO WESTERN FREEWAY (N3) ALONG THE WESTERN FREEWAY (N3), LEFT INTO BEREA ROAD NORTH, INTO OLD DUTCH ROAD, ALICE STREET, RIGHT INTO GREY STREET, LEFT INTO COMMERCIAL, LEFT INTO FIELD STREET TO SOLDIER'S WAY TAXI RANK.

FROM COMMERCIAL ROAD, TURN RIGHT INTO GARDNER STREET, RIGHT INTO PINE STREET TO WESTERN FREEWAY.

FROM SOLDIER'S WAY TAXI RANK, TO FIELD STREET, LEFT INTO LEOPOLD STREET, TO CANNONGATE ROAD, INTO WESTERN FREEWAY (N3), INTO N2, INANDA ROAD OFF-RAMP, INANDA HIGHWAY, MALANDELA ROAD.

12.2 2206UB21004R00048164 - FROM KWAMASHU SECTIONS C,D,& B,K & J AND L & M TO DURBAN

2.1 C. D & B:

UBUBANE ROAD, RIGHT INTO ISIGWEGWE ROAD, INTO ISIPINGO ROAD, LEFT INTO AMANZIMTOTI ROAD, LEFT INTO MALANDELA ROAD, INTO INANDA ROAD, INTO INANDA HIGHWAY, RIGHT INTO N2, INTO WESTERN FREEWAY (N3) ALONG WESTERN FREEWAY (N3), LEFT TO BEREA ROAD NORTH, OLD DUTCH ROAD, ALICE STREET, RIGHT INTO GREY STREET, LEFT INTO COMMERCIAL, LEFT INTO FIELD TO SOLDIER'S WAY TAXI RANK.

FROM COMMERCIAL ROAD, RIGHT GARDNER STREET, RIGHT INTO PINE STREET INTO WESTERN FREEWAY.

MALANDELA ROAD, M25, N2, INTO WESTERN FREEWAY (N3).

NKONJANE ROAD, LEET INTO SIGWACA ROAD, RIGHT INTO PHOTHWE ROAD, RIGHT INTO MPANGELE ROAD, LEET INTO MCAKA ROAD, LEET INTO MKHIWANE ROAD, RIGHT INTO SIGWACA ROAD, RIGHT INTO FROTHWE ROAD, RIGHT INTO MARINGELE ROAD, LINTO MACAR ROAD, LEFT INTO MICHAR ROAD, RIGHT INTO MALANDELA ROAD, RIGHT INTO MALANDELA ROAD, RIGHT INTO MALANDELA ROAD, INTO INDANDA HIGHWAY, RIGHT INTO WESTERN FREEWAY (N3) EAST BOUND, ALONG TO WESTERN FREEWAY (N3), LEFT TO BEREA ROAD NORTH, INTO OLD DUTCH ROAD, ALICE STREET, RIGHT INTO GREY STREET, LEFT INTO COMMERCIAL, LEFT INTO FIELD, TO SOLDIER'S WAY TAXI RANK.

ALTERNATIVELY

FROM COMMERCIAL ROAD, RIGHT INTO GARDNER STREET, RIGHT INTO PINE STREET TO WESTERN FREEWAY.

ALTERNATIVELY.

MALANDELA ROAD, M25, N2, INTO WESTERN FREEWAY (N3),

BHEJANE ROAD. RIGHT INTO HLOBANE ROAD, LEFT INTO LUTHULI ROAD, RIGHT INTO ZULU ROAD, LEFT INTO NTOMBELA ROAD, RIGHT INTO MALANDELA ROAD, INTO INANDA ROAD, INTO INANDA HIGHWAY, RIGHT INTO N2 WESTERN FREEWAY (N3) EAST BOUND, ALONG TO WESTERN FREEWAY (N3), LEFT TO BEREA ROAD, INTO OLD DUTCH ROAD, ALICE STREET, RIGHT INTO GREY STREET, LEFT INTO COMMERCIAL, LEFT INTO FIELD STREET, TO SOLDIER'S WAY TAXI RANK.

ALTERNATIVELY.

FROM COMMERCIAL ROAD, RIGHT INTO GARDNER STREET, RIGHT INTO PINE STREET TO WESTERN FREEWAY.

AI TERNATIVEI Y

MALANDELA ROAD, M25, N2, INTO WESTERN FREEWAY (N3),

ALTERNATIVELY.

NYALA ROAD, LEFT INTO PHITHI, INTO MDONI ROAD, NYALA, INTO MBONDWE ROAD, RIGHT INTO SIBISI ROAD, INTO MKHWANAZI ROAD, LEFT INTO MAKHATHINI ROAD, LEFT INTO MLANGENI ROAD, LEFT INTO NTOMBELA ROAD INTO INANDA ROAD, INTOINANDA HIGHWAY, RIGHT INTO N2 INTO WESTERN FREEWAY, (N3) EAST BOUND, ALONG TO WESTERN FREEWAY (N3) LEFT TO BEREA ROAD NORTH, INTO OLD DUTCH ROAD, ALICE STREET, RIGHT INTO GREY STREET, LEFT INTO COMMERCIAL, LEFT INTO FIELD STREET, TO SOLDIER'S WAY TAXI RANK.

AI TERNATIVEI Y

FROM COMMERCIAL ROAD, RIGHT INTO GARDNER STREET, RIGHT INTO PINE STREET TO WESTERN FREEWAY.

ALTERNATIVELY.

MALANDELA ROAD, M25, N2 INTO WESTERN FREEWAY (N3).



12.3	2206UW2206RK00048168 - KWA-MASHU TO PINETOWN			
	3 A. FROM APPROVED TAXI RANK IN KWA-MASHU TO APPROVED TAXI RANK IN PINETOWN VIA BESTER, CROSSROADS DIRECT AND RETURN MALANDELA ROAD, LEFT INTO BHEJANE ROAD, ALONG BHEJANE ROAD, LEFT INTO SIBISI ROAD, RIGHT INTO NYALA ROAD, RIGHT INTO BHUROAD, RIGHT INTO NTUZUMA ACCESS, RIGHT INTO M25 ON- RAMP AND PROCEED TO BESTER'S TAXI RANK.			
	ALONG MALANDELA ROAD, LEFT INTO BHEJANE ROAD, RIGHT INTO ZULU ROAD, LEFT INTO NTOMBELA ROAD, LEFT INTO MALANDELA ROAD A PROCEED TO CROSSROADS TAXI RANK.			
	FROM THE RANK AT KWA-MASHU STATION ALONG ANY OF THE ROUTES ABOVE INTO AND ALONG MALANDELA ROAD, INTO INANDA ROAD, RIGHT INTO THE N2, RIGHT INTO M19, ALONG THE M19, INTO ST.JOHN AVENUE, RIGHT INTO OLD MAIN ROAD (M31), LEFT INTO CROMPTON ROAD, RIGHT INTO HILL STREET AND PROCEED TO THE TAXI RANK.			
12.4	2206UW2206UW00048169 - KWA-MASHU TO STANGER			
	FROM APPROVED TAXI RANK IN KWA-MASHU TO APPROVED TAXI RANK IN STANGER TO VERULAM ALONG MALANDELA ROAD, RIGHT INTO M25, LEFT INTO THE N2, ALONG THE N2 LEFT INTO M41, ALONG THE M41 RIGHT INTO WICK STREET, LEFT INTO M41, ALONG THE M41 RIGHT INTO WICK STREET, RIGHT INTO R102, PROCEED ALONG R102, PROCEED ALONG R102 TO STANGER DIRECT AND RETURN.			
12.5	2206UW2206M100048173 - KWA-MASHU TO POINT			
	INWARDS: FROM KWA-MASHU TAXI RANK INTO MALANDELA ROAD, INTO M25 INTO NORTH COAST ROAD, INTO UMGENI ROAD, LEFT INTO ARGYLE ROAD, RIGHT INTO BRICKHILL ROAD, INTO POINT ROAD, DIRECT AND RETURN.			
	OUTWARDS: FROM POINT ROAD, RIGHT INTO BAY TERRACE ROAD, RIGHT INTO STANGER STREET, INTO ARGYLE ROAD, INTO UMGENI ROAD, INTO M25, LEFT INTO MALANDELA ROAD, INTO KWA-MASHU TAXI RANK.			
12.6	2206UW2206UW00049427 - CONDITIONS:  1. PASSENGERS MAY BE PICKED UP AND /OR SET DOWN ONLY AT DESIGNATED TAXI RANKS OR TAXI STOPS, WHICH SHALL EXCLUDE BUS STOPS.  2. ENTRY OR RANKING ON PRIVATE PROPERTY IS NOT PERMITED WITHOUT THE WRITTEN PERMISSION OF THE LANDLORD, A COPY OF WHICH MUST BE SUPPLIED TO THE BOARD.  3. WITHOUT HAVING ENTERED INTO AN AGREEMENT WITH OTHER OPERATORS ON A COMMON ROUTE AS CONTEMPLATED BY SECTION 88(2)(B)OF			
	ACT 22 OF 2000, THE PICKING UP OR SETTING DOWN OF PASSENGERS ON SUCH ROUTE IS NOT PERMITTED. A COPY OF SUCH AGREEMENT MUST BE SUPPLIED TO THE BOARD.			
	4. A RANKS, WHETHER ON-STREET OR OFF-STREET, ONLY THE TAXIS THAT CAN BE ACCOMODATED IN THE DEMARCATED AREA MAY OCCUPY THE RANK. EXCESS VEHICLES MUST HOLD ELSEWHERE.			
	5. RANK PERMITS OR LETTERS OF AUTHORITY MUST BE PRODUCED IN RESPECT OF ALL RANKS IN MUNICIPAL AREA, IN PARTICULAR MAJOR TOWNS AND CITIES AND IN PARTICULAR INTER-PROVINCIAL DESTINATIONS.			
	6. THE ALLOCATION OF ANY ROUTE OR PORTION OF A ROUTE IS SUBJECT TO THE CONDITION THAT IT HAS BEEN APPROVED AND ALLOCATED IN GOOD FAITH AND THAT SUCH ROUTE WILL BE INVALID SHOULD IT TRANSPIRE THAT THE ROUTE OR PORTION THEREOF WILL, OR HAS CAUSED CONFLICT DUE TO IT HAVING BEEN APPROVED BASED ON INCORRECT OR FALSE INFORMATION SUPPLIED TO THE BOARD OR AS A RESULT OF AN ERRORS. IN SUCH INSTANCE THE OPERATING LICENCE MUST BE RETURNED TO THE BOARD FOR CORRECTION.			
	7. THE VEHICLE MUST BE COVERED BY MOTOR VEHICLE INSURANCE AS WELL AS PERSONAL LIABILITY INSURANCE.			



# **GAZETTE**

LGKZNG08-2021-JUN **REGION: ALL** 

Applicant: MH ZULU ID NO. 7411275479089 3)

Association: IKHWEZI LOCAL AND LONG DISTANCE TA

**Existing Licence Holder:** NOT APPLICABLE **ID NO.** NOT APPLICABLE 5)

Type of application: ADD AUTHORISATIONS/ROUTES 7)

Vehicle Type: MINIBUS 9) Region: ZULULAND

11)

2) Gazette Number: LGKZNG08-2021-JUN

**Applicant Address:** P O BOX 520 PONGOLA 4)

3170

**Existing Licence Holder Address:** NOT APPLICABLE 6)

Operating Licence Number: LGKZN0803000937 8)

1 X 15 (SEATED) + 0 (STANDING) 10)

12.1



Applicant: BH NKOSI ID NO. 5801075484085 3)

Association: IKHWEZI LOCAL AND LONG DISTANCE TA

**Existing Licence Holder:** NOT APPLICABLE **ID NO.** NOT APPLICABLE 5)

Type of application: ADD AUTHORISATIONS/ROUTES 7)

Vehicle Type: MINIBUS 9)

Region: ZULULAND 11)

2) Gazette Number: LGKZNG08-2021-JUN

**Applicant Address:** PO BOX 1124 PONGOLA 4)

3170

**Existing Licence Holder Address:** NOT APPLICABLE 6)

Operating Licence Number: LGKZN0803000645 8)

1 X 15 (SEATED) + 0 (STANDING) 10)

12.1



**REGION: ALL** 

Operating Licence Number: LGKZN0803001271

2) Gazette Number: LGKZNG08-2021-JUN

3) Applicant: VP DLAMINI ID NO. 5711085419080 Association: IKHWEZI LOCAL AND LONG DISTANCE TA

ТА

4) Applicant Address: PO BOX 673 PONGOLA 3170

6) Existing Licence Holder Address: NOT APPLICABLE

5) Existing Licence Holder: NOT APPLICABLE ID NO. NOT APPLICABLE

Application Number: APP0107026

Type of application: ADD AUTHORISATIONS/ROUTES

9) Vehicle Type: MINIBUS

10) 1 X 13 (SEATED) + 0 (STANDING)

11) Region: ZULULAND

1)

7)

12.1

KZNNRCBC601NS122779 - PONGOLA TO PONGOLA (NTUMBANE)
DESCRIPTION: PONGOLA TO PONGOLA (NTUMBANE) FROM PONGOLA TAXI RANK, TURN RIGHT IN TO N2 AND PROCEED TO MADANYINI PICK UP AND
DROP OFF, PROCEED WITH N2 TO KWALUBISI PICK UP AND DROP OFF, PROCEED WITH N2 TO GODLWAYO PICK UP AND DROP OFF, PROCEED WITH
N2 TO ITSHELEJUBA PICK UP AND DROPO OFF, CONTINUE WITH N2, LEAVE N2 AND TURN LEFT TO D1867, PROCEED TO BELGRADE PICK UP AND
DROOP OFF, CONTINUE WITH D1867 TO KHIPHUNYAWO PICK UP AND DROP OFF, CONTINUE WITH DL 867, LEAVE D1867 AND TURN LEFT TO DL 869
PROCEED TO KWAMASHAYA TAXI RANK AND RETURN WITH THE SAME ROUTE.

8)



1) Application Number: APP0107033

3) Applicant: SIZO THEMBA SITHOLE ID NO. 7307195353083

Association: IKHWEZI LOCAL AND LONG DISTANCE TA

5) Existing Licence Holder: NOT APPLICABLE ID NO. NOT APPLICABLE

7) Type of application: ADD AUTHORISATIONS/ROUTES

9) Vehicle Type: MINIBUS

11) Region: ZULULAND

2) Gazette Number: LGKZNG08-2021-JUN

4) Applicant Address: PO BOX 1553 PONGOLA 3170

6) Existing Licence Holder Address: NOT APPLICABLE

Operating Licence Number: LGKZN0803000147

10) 1 X 15 (SEATED) + 0 (STANDING)

12.1 KZNNRCBC601NS122779 - PONGOLA TO PONGOLA (NTUMBANE)
DESCRIPTION: PONGOLA TO PONGOLA (NTUMBANE) FROM PONGOLA TAXI RANK, TURN RIGHT IN TO N2 AND PROCEED TO MADANYINI PICK UP AND
DROP OFF, PROCEED WITH N2 TO KWALUBISI PICK UP AND DROP OFF, PROCEED WITH N2 TO GODLWAYO PICK UP AND DROP OFF, PROCEED WITH
N2 TO ITSHELEJUBA PICK UP AND DROOP OFF, CONTINUE WITH N2, LEAVE N2 AND TURN LEFT TO D1867, PROCEED TO BELGRADE PICK UP AND
DROOP OFF, CONTINUE WITH D1867 TO KHIPHUNYAWO PICK UP AND DROP OFF, CONTINUE WITH DL 867, LEAVE D1867 AND TURN LEFT TO DL 869
PROCEED TO KWAMASHAYA TAXI RANK AND RETURN WITH THE SAME ROUTE.

8)



1) Application Number: APP0107130

 Applicant: LG NZIMANDE ID NO. 6211110868087

Association: IKHWEZI LOCAL AND LONG DISTANCE TA

5) Existing Licence Holder: NOT APPLICABLE ID NO. NOT APPLICABLE

7) Type of application: ADD AUTHORISATIONS/ROUTES

9) Vehicle Type: MINIBUS

11) Region: ZULULAND

2) Gazette Number: LGKZNG08-2021-JUN

4) Applicant Address: PO BOX 3276 PONGOLA 3170

6) Existing Licence Holder Address: NOT APPLICABLE

8) Operating Licence Number: LGKZN0803001291

10) 1 X 15 (SEATED) + 0 (STANDING)



1) Application Number: APP0110692

3) Applicant: NE MATHE ID NO. 5408070795083

Association: IKHWEZI LOCAL AND LONG DISTANCE TA

5) Existing Licence Holder: NOT APPLICABLE ID NO. NOT APPLICABLE

7) Type of application: ADD AUTHORISATIONS/ROUTES

9) Vehicle Type: MINIBUS

11) Region: ZULULAND

2) Gazette Number: LGKZNG08-2021-JUN

4) Applicant Address: P. O. BOX 520 PONGOLA 3170

6) Existing Licence Holder Address: NOT APPLICABLE

8) Operating Licence Number: LGKZN0803000014

10) 1 X 15 (SEATED) + 0 (STANDING)



**REGION: ALL** 

Applicant: MG MTHETHWA ID NO. 6008020356082 3)

Association: IKHWEZI LOCAL AND LONG DISTANCE TA

**Existing Licence Holder:** NOT APPLICABLE **ID NO.** NOT APPLICABLE 5)

Type of application: ADD AUTHORISATIONS/ROUTES

Vehicle Type: MINIBUS 9) Region: ZULULAND

11)

7)

2) Gazette Number: LGKZNG08-2021-JUN

**Applicant Address:** P O BOX 4243 PONGOLA 4)

3170

**Existing Licence Holder Address:** NOT APPLICABLE 6)

Operating Licence Number: LGKZN0803001294 8)

1 X 15 (SEATED) + 0 (STANDING) 10)

12.1



**REGION: ALL** 

[1]	Application Number:	APP0113080
-----	---------------------	------------

Applicant: BD LUSHABA ID NO. 5810100841086 3)

Association: IKHWEZI LOCAL AND LONG DISTANCE TA

**Existing Licence Holder:** NOT APPLICABLE **ID NO.** NOT APPLICABLE 5)

Type of application: ADD AUTHORISATIONS/ROUTES 7)

Vehicle Type: MINIBUS 9)

Region: ZULULAND 11)

2) Gazette Number: LGKZNG08-2021-JUN

**Applicant Address:** PO BOX 1238 PONGOLA 4)

3170

**Existing Licence Holder Address:** NOT APPLICABLE 6)

Operating Licence Number: LGKZN0803000092 8)

1 X 15 (SEATED) + 0 (STANDING) 10)

12.1



**REGION: ALL** 

1) Application Number: APP0117267

Applicant: VA NZIMANDE ID NO. 5904185331087 3)

Association: IKHWEZI LOCAL AND LONG DISTANCE TA

**Existing Licence Holder:** NOT APPLICABLE **ID NO.** NOT APPLICABLE 5)

Type of application: ADD AUTHORISATIONS/ROUTES 7)

Vehicle Type: MINIBUS 9)

Region: ZULULAND 11)

2) Gazette Number: LGKZNG08-2021-JUN

**Applicant Address:** P O BOX 1462 PONGOLA 4)

3170

**Existing Licence Holder Address:** NOT APPLICABLE 6)

Operating Licence Number: LGKZN0803000048 8)

1 X 15 (SEATED) + 0 (STANDING) 10)

KZPRERC2796981 - PONGOLA TO NTUMBANE (KWAMASHAYA TAXI RANK)
FROM PONGOLA TAXI RANK, TURN RIGHT INTO N2 AND PROCEED TO MADANYINI PICK UP AND DROP PASSENGERS, PROCEED WITH N2 TO
KWALUBISI PICK UP AND DROP PASSENGERS, PROCEED WITH N2 TO GODLWAYO PICK UP AND DROP PASSENGERS, PROCEED WITH N2 TO
ITSHELE JUBA PICK UP AND DROP PASSENGERS CONTINUE WITH N2, LEAVE N2 AND TURN LEFT TO D1867 TO BELGRADE PICK UP AND DROP
PASSENGERS, CONTINUE WITH D1867 TO KHIPHUNYAWO PICK UP AND DROP PASSENGERS, LEAVE D1867 AND TURN LEFT TO D1869 PICK AND DROP
PASSENGERS, PROCEED AND TURN RIGHT TO KWAMASHAYA TAXI RANK DROP AND PICK PASSENGERS RETURN TO PONGOLA USING THE SAME 12.1 ROUTE AND PICKING AND DROPPING PASSENGERS ALONG THE ROUTE.



**REGION: ALL** 

1)	Application N	umber: APP0118533
----	---------------	-------------------

Applicant: VP KHUMALO ID NO. 6210045377081 3)

Association: IKHWEZI LOCAL AND LONG DISTANCE TA

5)

Type of application: ADD AUTHORISATIONS/ROUTES 7)

Vehicle Type: MIDIBUS 9)

**Existing Licence Holder:** NOT APPLICABLE **ID NO.** NOT APPLICABLE

Region: ZULULAND 11)

2) Gazette Number: LGKZNG08-2021-JUN

**Applicant Address:** PO BOX 1207 PONGOLA 4)

3170

**Existing Licence Holder Address:** NOT APPLICABLE 6)

Operating Licence Number: LGKZN0803001283 8)

1 X 22 (SEATED) + 0 (STANDING) 10)

12.1



1) Application Number: APP0118534

3)

Applicant: VP KHUMALO ID NO. 6210045377081 Association: IKHWEZI LOCAL AND LONG DISTANCE TA

**Existing Licence Holder:** NOT APPLICABLE **ID NO.** NOT APPLICABLE 5)

Type of application: ADD AUTHORISATIONS/ROUTES 7)

Vehicle Type: MINIBUS 9)

Region: ZULULAND 11)

12.1

2) Gazette Number: LGKZNG08-2021-JUN

**Applicant Address:** PO BOX 1207 PONGOLA 4)

3170

**Existing Licence Holder Address:** NOT APPLICABLE 6)

Operating Licence Number: LGKZN0803000049 8)

1 X 15 (SEATED) + 0 (STANDING) 10)



**REGION: ALL** 

1	) Application	Number:	APP01	19330
---	---------------	---------	-------	-------

Applicant: MM ZWANE ID NO. 6810295330084 3)

Association: IKHWEZI LOCAL AND LONG DISTANCE TA

Existing Licence Holder: NOT APPLICABLE ID NO. NOT APPLICABLE 5)

Type of application: ADD AUTHORISATIONS/ROUTES 7)

Vehicle Type: MINIBUS 9)

Region: ZULULAND 11)

Gazette Number: LGKZNG08-2021-JUN 2)

**Applicant Address:** P O BOX 1796 PONGOLA 4) 3170

Existing Licence Holder Address: NOT APPLICABLE 6)

Operating Licence Number: LGKZN0803001286 8)

10) 1 X 15 (SEATED) + 0 (STANDING)

KZPRERC2796981 - PONGOLA TO NTUMBANE (KWAMASHAYA TAXI RANK)
FROM PONGOLA TAXI RANK, TURN RIGHT INTO N2 AND PROCEED TO MADANYINI PICK UP AND DROP PASSENGERS, PROCEED WITH N2 TO
KWALUBISI PICK UP AND DROP PASSENGERS, PROCEED WITH N2 TO GODLWAYO PICK UP AND DROP PASSENGERS, PROCEED WITH N2 TO
ITSHELEJUBA PICK UP AND DROP PASSENGERS CONTINUE WITH N2, LEAVE N2 AND TURN LEFT TO D1867 TO BELGRADE PICK UP AND DROP
PASSENGERS, CONTINUE WITH D1867 TO KHIPHUNYAWO PICK UP AND DROP PASSENGERS, LEAVE D1867 AND TURN LEFT TO D1869 PICK AND DROP
PASSENGERS, PROCEED AND TURN RIGHT TO KWAMASHAYA TAXI RANK DROP AND PICK PASSENGERS RETURN TO PONGOLA USING THE SAME
ROUTE AND PICKING AND DROPPING PASSENGERS ALONG THE ROUTE. 12.1



# **GAZETTE**

LGKZNG08-2021-JUN REGION: ALL

1)	Application Number: APP0119408	2)	Gazette Number: LGKZNG08-2021-JUN					
'	Applicant: CSN MTHOMBO ID NO. 7812225341081 Association: INGWAVUMA TAXI ASSOCIATION	4)	Applicant Address: PO BOX 163 INGWAVUMA 3968					
	Existing Licence Holder: NOT APPLICABLE ID NO. NOT APPLICABLE	6)	Existing Licence Holder Address: NOT APPLICABLE					
7)	Type of application: ADD AUTHORISATIONS/ROUTES	8)	Operating Licence Number: LGKZN0603000410					
,	Vehicle Type: MINIBUS	10)	1 X 15 (SEATED) + 0 (STANDING)					
11)	Region: UMKHANYAKUDE							
12.1	KZPRERC2722844 - BHAMBANANA TO JOHANNESBURG  FROM BHAMBANANA TAXI RANK TO JOHANNESBURG TURN LEFT INTO P522/1 PASS NKONKONI TURN RIGHT TO N2, PASS PONGOLA PASS PIET RETIEF, TURN RIGHT INTO N17 PASS ERMELO VIA TRICHARD VIA BETHAL N17 VIA KINROSS ALENDRA AND SPRINGS.  TURN LEFT TO RISSIK TURN RIGHT DE VILLIERS TO PARK CITY IN JOHANNESBURG OR TURN TO JOE SLOVO TURN LEFT TO WOLMARANS AND TURN LEFT TO HARRISON TO DE VILLIERS TO PARK CITY IN JOHANNESBURG.  RETURN BACK SAME ROUTE.							
12.2	KZPRERC2722746 - BHAMBANANA TO EMPANGENI							
	FROM BHAMBANANA TAXI RANK TURN LEFT TO P522/1 PASS JOZINI, PASS NKONKONI TURN LEFT TO N2 PASS HLUHLUWE, PASS MTUBATUBA AND TURN LEFT TO R102 TURN RIGHT TO EMPANGENI TAXI RANK (BOXER) DROP OFF AND RETURN BACK USING THE SAME ROUTE WITH PASSENGERS.							
12.3	KZPRERC2722648 - BHAMBANANA TO DURBAN							
	FROM BHAMBANANI TAXI RANK TURN LEFT TO P22/1 PASS JOZINI, PASS NKONKONI TURN TO N2 PASS HLUHLUWE, PASS MTUBATUBA PASS EMPANGENI, PASS TONGAAT, PASS BALLITO, THEN LEFT TO R102 STRAIGHT INTO YMCA TAXI RANK AND RETURN BACK USING THE SAME ROUTE WITH PASSENGERS.							
12.4	KZPRERC2722697 - FROM BHAMBANANA TAXI RANK TURN LEFT TO P522/1 PASS JOZINI, PASS NKONKONI TURN LEFT INTO N2 PASS HLUHLUWE PASS MTUBATUBA AND TURN LEFT TO R618 SUNROSH ROAD WITH PASSENGERS.							
12.5	KZPRERC2722305 - BHAMBANANA TO INGWAVUMA							
	FROM BHAMBANANA TAXI RANK TURN RIGHT INTO P522/1, TURN LEFT P443 PICK AND DROP UP TO INGWAVUMA TAXI RANK.	STRAIG	GHT PASS INGWAVUMA BRIDGE NTAMBAYENGWE, PASS QHATHA					
12.6	KZPRERC2722354 - BHAMBANANA TO NDUMO							
	FROM BHAMBANANA TAXI RANK TURN RIGHT INTO P522/1, TURN RIGHT INTO P522/2 PASS MAKWAKWA PICK AND DROP TURN LEFT INTO P435 MAKHASINI PICK AND DROP STRAIGHT UP TO NDUMO TAXI RANK							
12.7 KZPRERC2722501 - BHAMBANANA TO MSIYANE								
	FROM BHAMBANANA TAXI RANK TURN RIGHT INTO P522/1, TURN LEFT INTO P443 PASS INGWAVUMA BRIDGE, TURN LEFT INTO D850 NYAMANE PICK AND DROP PASS NYAMANE, PASS THEMBELIHLE PICK AND DROP PROCEED STRAIGHT UP TO MSIYANE TAXI RANK AND RETURN BACK WITH PASSENGER USING THE SAME ROUTE.							
12.8	KZPRERC2722403 - BHAMBANANA TO KWANGWANASE							
	FROM BHAMBANANA TAXI RANK TURN RIGHT INTO P522/1, TURN RIGHT INT AND DROP, PASS PHELANDABA PICK AND DROP,EZAMGOMENI ROAD PASS RETURN BACK WITH PASSENGERS USING THE SAME ROUTE.							
12.9								
	FROM BHAMBANANA TAXI RANK TURN RIGHT INTO P522/1, TURN LEFT INTO P443 PASS BRIDGE PICK AND DROP TURN RIGHT INTO D1840 NONJINJIKAZI PICK AND DROP PASS MBANDLENI PICK AND DROP, MANYISENI D1842 TURN RIGHT INTO D1884 PROCEED TO EKUHLEHLENI DROP OFF AND PICK UP AND RETURN BACK WITH PASSENGERS USING THE SAME ROUTE.							
12.10	KZPRERC2722599 - BHAMBANANA TO SHEMULA							
	FROM BHAMBANANA TAXI RANK TURN LEFT INTO P522/ THEN TURN LEFT IN PICK AND DROP, PASS MZIYENI STRAIGHT UP TO SHEMULA TAXI RANK ANI	NTO D20 RETUR	37 PICK AND DROP TURN RIGHT INTO D1836 PASS KWAMBUZI RN WITH PASSENGERS USING THE SAME ROUTE					
12.11	KZPRERC2722452 - BHAMBANANA TO GWALIWENI FROM BHAMBANANA TAXI RANK TURN RIGHT INTO P522/1, TURN LEFT INTO	) P443 P	ICK AND DROP TURN LEFT INTO D1837 PICK AND DROP PROCEED					
	STRAIGHT TO GWALIWENI TAXI RANK AND RETURN BACK USING THE SAME							
12.12	KZPRERC2722795 - BHAMBANANA TO PONGOLA		NULTURN RIGHT TO PONGOLA AND DETURN DOCUMENTS TO					
	FROM BHAMBANANA TAXI RANK TURN LEFT TO P522/1 PASS JOZINI, PASS I SAME ROUTE WITH PASSENGERS.	NKONKO	INI TURN RIGHT TO PONGOLA AND RETURN BACK USING THE					
12.13	KZPRERC2722158 - FROM BHAMBANANA TAXI RANK TO MKUZE TURN LEFT INTO P522/1 MABHONOYINI PICK AND DROP TO JOZINI PICK AND DROP, NKONKONI TURN LEFT INTO N2 AND TURNS LEFT TO MKUZE TAXI RANK RETURNING BACK USING THE SAME ROUTE WITH PASSENGERS							
12.14	KZPRERC2722207 - BHAMBANANA TO MANYISENI							
	FROM BHAMBANANA TAXI RANK TO MKUZE TURN LEFT INTO P522/1 MABHC LEFT INTO N2 AND TURN LEFT TO MKUZE TAXI RANK RETURNING BACK US THIS IS THE NEW ROUTE, THE DISTANCE FROM BHAMBANANI IS ABOUT TH ROUTE TO MANYISE BUT THEY ARE STARTING AT MKUZE TAXI RANK.	ING THE	SAME ROUTE WITH PASSENGERS.					
12.15	KZPRERC2722256 - BHAMBANANA TO JOZINI							
	FROM BHAMBANANA TAXI RANK TURN LEFT INTO P522/1 STRAIGHT AT MABHANOYINI PICK AND DROP, MSIYANE PICK AND DROP TURN RIGHT UP TO JOZINI TAXI RANK AND RETURN BACK USING THE SAME ROUTE WITH PASSENGERS.							

5)



## **GAZETTE** LGKZNG08-2021-JUN

**REGION: ALL** 

1) Application Number: APP0119424

Applicant: MP NDLANGAMANDLA ID NO. 6104055868081 3)

**ID NO.** NOT APPLICABLE

Association: IKHWEZI LOCAL AND LONG DISTANCE TA

2) Gazette Number: LGKZNG08-2021-JUN

**Applicant Address:** PO BOX 520 PONGOLA 4)

**Existing Licence Holder Address:** 6)

NOT APPLICABLE

Operating Licence Number: LGKZN0803001270 8)

1 X 15 (SEATED) + 0 (STANDING) 10)

7) Type of application: ADD AUTHORISATIONS/ROUTES

Existing Licence Holder: NOT APPLICABLE

Vehicle Type: MINIBUS 9)

Region: ZULULAND 11)

12.1



**REGION: ALL** 

Applicant: SJ NCUBE ID NO. 5801185499080 3)

Association: IKHWEZI LOCAL AND LONG DISTANCE TA

**Existing Licence Holder:** NOT APPLICABLE **ID NO.** NOT APPLICABLE 5)

Type of application: ADD AUTHORISATIONS/ROUTES 7)

Vehicle Type: MINIBUS 9)

Region: ZULULAND 11)

2) Gazette Number: LGKZNG08-2021-JUN

**Applicant Address:** PO BOX 511 PONGOLA 4)

3170

**Existing Licence Holder Address:** NOT APPLICABLE 6)

Operating Licence Number: LGKZN0803000740 8)

1 X 15 (SEATED) + 0 (STANDING) 10)

KZPRERC2796981 - PONGOLA TO NTUMBANE (KWAMASHAYA TAXI RANK)
FROM PONGOLA TAXI RANK, TURN RIGHT INTO N2 AND PROCEED TO MADANYINI PICK UP AND DROP PASSENGERS, PROCEED WITH N2 TO
KWALUBISI PICK UP AND DROP PASSENGERS, PROCEED WITH N2 TO GODLWAYO PICK UP AND DROP PASSENGERS, PROCEED WITH N2 TO
ITSHELE JUBA PICK UP AND DROP PASSENGERS CONTINUE WITH N2, LEAVE N2 AND TURN LEFT TO D1867 TO BELGRADE PICK UP AND DROP
PASSENGERS, CONTINUE WITH D1867 TO KHIPHUNYAWO PICK UP AND DROP PASSENGERS, LEAVE D1867 AND TURN LEFT TO D1869 PICK AND DROP
PASSENGERS, PROCEED AND TURN RIGHT TO KWAMASHAYA TAXI RANK DROP AND PICK PASSENGERS RETURN TO PONGOLA USING THE SAME 12.1 ROUTE AND PICKING AND DROPPING PASSENGERS ALONG THE ROUTE.



**REGION: ALL** 

1)	Application Number	: APP0119447
----	--------------------	--------------

Applicant: SJ NCUBE ID NO. 5801185499080 3)

Association: IKHWEZI LOCAL AND LONG DISTANCE TA

**Existing Licence Holder:** NOT APPLICABLE **ID NO.** NOT APPLICABLE 5)

Type of application: ADD AUTHORISATIONS/ROUTES 7)

Vehicle Type: MINIBUS 9)

Region: ZULULAND 11)

2) Gazette Number: LGKZNG08-2021-JUN

**Applicant Address:** PO BOX 511 PONGOLA 4)

3170

**Existing Licence Holder Address:** NOT APPLICABLE 6)

Operating Licence Number: LGKZN0803001376 8)

1 X 15 (SEATED) + 0 (STANDING) 10)

KZPRERC2796981 - PONGOLA TO NTUMBANE (KWAMASHAYA TAXI RANK)
FROM PONGOLA TAXI RANK, TURN RIGHT INTO N2 AND PROCEED TO MADANYINI PICK UP AND DROP PASSENGERS, PROCEED WITH N2 TO
KWALUBISI PICK UP AND DROP PASSENGERS, PROCEED WITH N2 TO GODLWAYO PICK UP AND DROP PASSENGERS, PROCEED WITH N2 TO
ITSHELE JUBA PICK UP AND DROP PASSENGERS CONTINUE WITH N2, LEAVE N2 AND TURN LEFT TO D1867 TO BELGRADE PICK UP AND DROP
PASSENGERS, CONTINUE WITH D1867 TO KHIPHUNYAWO PICK UP AND DROP PASSENGERS, LEAVE D1867 AND TURN LEFT TO D1869 PICK AND DROP
PASSENGERS, PROCEED AND TURN RIGHT TO KWAMASHAYA TAXI RANK DROP AND PICK PASSENGERS RETURN TO PONGOLA USING THE SAME 12.1 ROUTE AND PICKING AND DROPPING PASSENGERS ALONG THE ROUTE.



REGION: ALL

1)	Application Number: APP0119533	2)	Gazette Number: LGKZNG08-2021-JUN					
3)	Applicant: SA MKHIZE ID NO. 6409105833088 Association: HIGHFLATS TAXI ASSOCIATION	4)	Applicant Address: P O BOX 171 HIGHFLATS KWA-ZULU NATAL 3306					
5)	Existing Licence Holder: NOT APPLICABLE ID NO. NOT APPLICABLE	6)	Existing Licence Holder Address: NOT APPLICABLE					
7)	Type of application: NEW OPERATING LICENCE	8)	Operating Licence Number: NOTAVAILABLE					
9)	Vehicle Type: MIDIBUS	10)	1 X 16 (SEATED) + 0 (STANDING)					
11)	Region: SISONKE	-						
12.1	1 2100HE21004R10048948 - HIGHFLATS TO DURBAN FROM HIGHFLATS TAXI RANK, TURN LEFT INTO R612 AND PROCEED TO PARK RYNIE, LEFT INTO N2 AND PROCEED TO DURBAN, ENTERING DURBAN ALONG THE (M4) SOUTHERN FREEWAY, TURN LEFT INTO MOORE ROAD AND PROCEED TO RANK 100A IN SYDNEY ROAD AND RETURN TO HIGHFLITAXI RANK AS FOLLOWS:							
	FROM SYDNEY ROAD TAXI RANK, RIGHT INTO CANBERRA ROAD OR MC DONALD ROAD, RIGHT INTO GALE STREET AND PROCEED AS PER ROUTE 1 IN THE OPPOSITE DIRECTION TO HIGHFLATS TAXI RANK.  INBOUND ROUTE							
	SAME AS ROUTE 1 UP TO M4 THEN: LEFT INTO SMITH STREET OR LEFT INTO MOORE ROAD, RIGHT INTO WARWICK AVENUE, LEFT INTO ETNA LAN AND PROCEED TO ETNA ROAD TAXI RANK, AND RETURN SUBSTANTIALLY ALONG THE SAME ROUTES TO HIGHFLATS.							
12.2	2100HE2100H310048949 - HIGHFLATS TO PIETERMARITZBURG FROM HIGH FLATS TAXI RANK, RIGHT INTO AND ALONG R612, TURN RIGHT INTO R56 AND PROCEED TO PORT SHEPSTONE ROAD TAXI RANK IN RICHMOND AND RETURN TO R56 AND PROCEED TO PIETERMARITZBURG, ENTERING PIETERMARITZBURG ALONG RICHMOND ROAD, ALEXANDRA ROAD, LEFT INTO COMMERCIAL ROAD, RIGHT INTO LONGMARKET STREET, LEFT INTO OLD MARKET TAXI RANK AND RETURN ALONG LONGMARKET STREET, RIGHT INTO BOSCHOFF STREET, RIGHT INTO LOOP STREET, LEFT INTO COMMERCIAL ROAD AND RETURN TO HIGHFLATS ALONG THE SAME ROUTE IN THE OPPOSITE DIRECTION.							
12.3	2100HE22066O10048951 - HIGHFLATS TO UMZINTO							
10.4	FROM HIGHFLATS TAXI RANK, TURNS LEFT INTO R612 AND PROCEED TO U	MZINTO	TAXI RANK AND RETURN ALONG THE SAME ROUTE.					
12.4	2100HE22066O10048952 - HIGHFLATS TO HLOKOZI FROM HIGHFLATS TAXI RANK INTO R612, TURN INTO AND ALONG P73 TO HI	OKOZI	TAXI RANK AND RETURN ALONG THE SAME ROUTE.					
12.5	2100HE22066V10048953 - HIGHFLATS TO ST FAITHS.							
	FROM HIGHFLATS TAXI RANK TO ST FAITHS TAXI RANK ALONG P68 AND RETURN.							
12.6	2100HE22069U10048950 - HIGHFLATS TO IXOPO FROM HIGHFLATS TAXI RANK INTO ALONG R612 TO IXOPO, LEFT INTO MAIN STREET TO THE IXOPO TAXI RANK IN MAIN STREET AND RETURN TO HIGHFLATS TAXI RANK ALONG THE SAME ROUTE.							
12.7	.7 KZPRERC2750333 - HIGHFLATS TO ENDWEBU							
	FROM HIGHFLATS TAXI RANK TURN LEFT INTO R612 AND TURN RIGHT INTO HOLDING AREA PICKING AND DROPPING PASSENGERS ALONG THE ROUTE							



**REGION: ALL** 

3) Applicant: SE SIMELANE ID NO. 5804100578087

Association: IKHWEZI LOCAL AND LONG DISTANCE TA

5) Existing Licence Holder: NOT APPLICABLE ID NO. NOT APPLICABLE

7) Type of application: ADD AUTHORISATIONS/ROUTES

9) Vehicle Type: MINIBUS

11) Region: ZULULAND

2) Gazette Number: LGKZNG08-2021-JUN

4) Applicant Address: PO BOX 1307 PONGOLA

3170

6) Existing Licence Holder Address: NOT APPLICABLE

8) Operating Licence Number: LGKZN0803001296

10) 1 X 15 (SEATED) + 0 (STANDING)

12.1 KZPRERC2796981 - PONGOLA TO NTUMBANE (KWAMASHAYA TAXI RANK)
FROM PONGOLA TAXI RANK, TURN RIGHT INTO N2 AND PROCEED TO MADANYINI PICK UP AND DROP PASSENGERS, PROCEED WITH N2 TO
KWALUBISI PICK UP AND DROP PASSENGERS, PROCEED WITH N2 TO GODUWAYO PICK UP AND DROP PASSENGERS, PROCEED WITH N2 TO
ITSHELEJUBA PICK UP AND DROP PASSENGERS CONTINUE WITH N2, LEAVE N2 AND TURN LEFT TO D1867 TO BELGRADE PICK UP AND DROP
PASSENGERS, CONTINUE WITH D1867 TO KHIPHUNYAWO PICK UP AND DROP PASSENGERS, LEAVE D1867 AND TURN LEFT TO D1869 PICK AND DROP
PASSENGERS, PROCEED AND TURN RIGHT TO KWAMASHAYA TAXI RANK DROP AND PICK PASSENGERS RETURN TO PONGOLA USING THE SAME
ROUTE AND PICKING AND DROPPING PASSENGERS ALONG THE ROUTE.



**REGION: ALL** 

1	) Application	Number:	APP01	19666
---	---------------	---------	-------	-------

3)

Applicant: HN MALINGA ID NO. 6104100737083 Association: IKHWEZI LOCAL AND LONG DISTANCE TA

Existing Licence Holder: NOT APPLICABLE ID NO. NOT APPLICABLE 5)

Type of application: ADD AUTHORISATIONS/ROUTES 7)

Vehicle Type: MINIBUS 9)

Region: ZULULAND 11)

Gazette Number: LGKZNG08-2021-JUN 2)

**Applicant Address:** P. O. BOX 1709 PONGOLA 4) 3170

Existing Licence Holder Address: NOT APPLICABLE 6)

Operating Licence Number: LGKZN0803000131 8)

10) 1 X 15 (SEATED) + 0 (STANDING)

KZPRERC2796981 - PONGOLA TO NTUMBANE (KWAMASHAYA TAXI RANK)
FROM PONGOLA TAXI RANK, TURN RIGHT INTO N2 AND PROCEED TO MADANYINI PICK UP AND DROP PASSENGERS, PROCEED WITH N2 TO
KWALUBISI PICK UP AND DROP PASSENGERS, PROCEED WITH N2 TO GODLWAYO PICK UP AND DROP PASSENGERS, PROCEED WITH N2 TO
ITSHELEJUBA PICK UP AND DROP PASSENGERS CONTINUE WITH N2, LEAVE N2 AND TURN LEFT TO D1867 TO BELGRADE PICK UP AND DROP
PASSENGERS, CONTINUE WITH D1867 TO KHIPHUNYAWO PICK UP AND DROP PASSENGERS, LEAVE D1867 AND TURN LEFT TO D1869 PICK AND DROP
PASSENGERS, PROCEED AND TURN RIGHT TO KWAMASHAYA TAXI RANK DROP AND PICK PASSENGERS RETURN TO PONGOLA USING THE SAME
ROUTE AND PICKING AND DROPPING PASSENGERS ALONG THE ROUTE. 12.1



**REGION: ALL** 

- 1) Application Number: APP0119931
- 3) Applicant: SP NKOSI ID NO. 7204110589083
  - Association: IKHWEZI LOCAL AND LONG DISTANCE TA
- 5) Existing Licence Holder: NOT APPLICABLE ID NO. NOT APPLICABLE
- 7) Type of application: ADD AUTHORISATIONS/ROUTES
- 9) Vehicle Type: MINIBUS
- 11) Region: ZULULAND

- 2) Gazette Number: LGKZNG08-2021-JUN
- 4) Applicant Address: PO BOX 1941 PONGOLA 3170
- 6) Existing Licence Holder Address: NOT APPLICABLE
- 8) Operating Licence Number: LGKZN0803000191
- 10) 1 X 15 (SEATED) + 0 (STANDING)
- 12.1 KZPRERC2796981 PONGOLA TO NTUMBANE (KWAMASHAYA TAXI RANK)
  FROM PONGOLA TAXI RANK, TURN RIGHT INTO N2 AND PROCEED TO MADANYINI PICK UP AND DROP PASSENGERS, PROCEED WITH N2 TO
  KWALUBISI PICK UP AND DROP PASSENGERS, PROCEED WITH N2 TO GODLWAYO PICK UP AND DROP PASSENGERS, PROCEED WITH N2 TO
  ITSHELEJUBA PICK UP AND DROP PASSENGERS CONTINUE WITH N2, LEAVE N2 AND TURN LEFT TO D1867 TO BELGRADE PICK UP AND DROP
  PASSENGERS, CONTINUE WITH D1867 TO KHIPHUNYAWO PICK UP AND DROP PASSENGERS, LEAVE D1867 AND TURN LEFT TO D1869 PICK AND DROP
  PASSENGERS, PROCEED AND TURN RIGHT TO KWAMASHAYA TAXI RANK DROP AND PICK PASSENGERS RETURN TO PONGOLA USING THE SAME
  ROUTE AND PICKING AND DROPPING PASSENGERS ALONG THE ROUTE.



## **GAZETTE**

LGKZNG08-2021-JUN **REGION: ALL** 

- 1) Application Number: APP0119932
- Applicant: SP NKOSI ID NO. 7204110589083 3)
  - Association: IKHWEZI LOCAL AND LONG DISTANCE TA
- Existing Licence Holder: NOT APPLICABLE ID NO. NOT APPLICABLE 5)
- Type of application: ADD AUTHORISATIONS/ROUTES 7)
- Vehicle Type: MINIBUS 9) Region: ZULULAND

11)

- Gazette Number: LGKZNG08-2021-JUN 2)
- **Applicant Address:** PO BOX 1941 PONGOLA 4) 3170
- Existing Licence Holder Address: NOT APPLICABLE 6)
- Operating Licence Number: LGKZN0803000263 8)
- 10) 1 X 15 (SEATED) + 0 (STANDING)
- KZPRERC2796981 PONGOLA TO NTUMBANE (KWAMASHAYA TAXI RANK)
  FROM PONGOLA TAXI RANK, TURN RIGHT INTO N2 AND PROCEED TO MADANYINI PICK UP AND DROP PASSENGERS, PROCEED WITH N2 TO
  KWALUBISI PICK UP AND DROP PASSENGERS, PROCEED WITH N2 TO GODLWAYO PICK UP AND DROP PASSENGERS, PROCEED WITH N2 TO
  ITSHELEJUBA PICK UP AND DROP PASSENGERS CONTINUE WITH N2, LEAVE N2 AND TURN LEFT TO D1867 TO BELGRADE PICK UP AND DROP
  PASSENGERS, CONTINUE WITH D1867 TO KHIPHUNYAWO PICK UP AND DROP PASSENGERS, LEAVE D1867 AND TURN LEFT TO D1869 PICK AND DROP
  PASSENGERS, PROCEED AND TURN RIGHT TO KWAMASHAYA TAXI RANK DROP AND PICK PASSENGERS RETURN TO PONGOLA USING THE SAME
  ROUTE AND PICKING AND DROPPING PASSENGERS ALONG THE ROUTE. 12.1



**REGION: ALL** 

1) Application Number: APP0119935

3) Applicant: SP NKOSI ID NO. 7204110589083

Association: IKHWEZI LOCAL AND LONG DISTANCE TA

5) Existing Licence Holder: NOT APPLICABLE ID NO. NOT APPLICABLE

7) Type of application: ADD AUTHORISATIONS/ROUTES

9) Vehicle Type: MINIBUS

11) Region: ZULULAND

2) Gazette Number: LGKZNG08-2021-JUN

4) Applicant Address: PO BOX 1941 PONGOLA 3170

6) Existing Licence Holder Address: NOT APPLICABLE

8) Operating Licence Number: LGKZN0803000742

10) 1 X 13 (SEATED) + 0 (STANDING)

12.1 KZPRERC2796981 - PONGOLA TO NTUMBANE (KWAMASHAYA TAXI RANK)
FROM PONGOLA TAXI RANK, TURN RIGHT INTO N2 AND PROCEED TO MADANYINI PICK UP AND DROP PASSENGERS, PROCEED WITH N2 TO
KWALUBISI PICK UP AND DROP PASSENGERS, PROCEED WITH N2 TO GODLWAYO PICK UP AND DROP PASSENGERS, PROCEED WITH N2 TO
ITSHELEJUBA PICK UP AND DROP PASSENGERS CONTINUE WITH N2, LEAVE N2 AND TURN LEFT TO D1867 TO BELGRADE PICK UP AND DROP
PASSENGERS, CONTINUE WITH D1867 TO KHIPHUNYAWO PICK UP AND DROP PASSENGERS, LEAVE D1867 AND TURN LEFT TO D1869 PICK AND DROP
PASSENGERS, PROCEED AND TURN RIGHT TO KWAMASHAYA TAXI RANK DROP AND PICK PASSENGERS RETURN TO PONGOLA USING THE SAME
ROUTE AND PICKING AND DROPPING PASSENGERS ALONG THE ROUTE.



- 1) Application Number: APP0119936
- 3) Applicant: SP NKOSI ID NO. 7204110589083
  - Association: IKHWEZI LOCAL AND LONG DISTANCE TA
- 5) Existing Licence Holder: NOT APPLICABLE ID NO. NOT APPLICABLE
- 7) Type of application: ADD AUTHORISATIONS/ROUTES
- 9) Vehicle Type: MINIBUS
- 11) Region: ZULULAND

- 2) Gazette Number: LGKZNG08-2021-JUN
- 4) Applicant Address: PO BOX 1941 PONGOLA 3170
- 6) Existing Licence Holder Address: NOT APPLICABLE
- 8) Operating Licence Number: LGKZN0803000744
- 10) 1 X 15 (SEATED) + 0 (STANDING)
- 12.1 KZPRERC2796981 PONGOLA TO NTUMBANE (KWAMASHAYA TAXI RANK)
  FROM PONGOLA TAXI RANK, TURN RIGHT INTO N2 AND PROCEED TO MADANYINI PICK UP AND DROP PASSENGERS, PROCEED WITH N2 TO KWALUBISI PICK UP AND DROP PASSENGERS, PROCEED WITH N2 TO GODLWAYO PICK UP AND DROP PASSENGERS, PROCEED WITH N2 TO ITSHELEJUBA PICK UP AND DROP PASSENGERS CONTINUE WITH N2, LEAVE N2 AND TURN LEFT TO D1867 TO BELGRADE PICK UP AND DROP PASSENGERS, CONTINUE WITH D1867 TO KHIPHUNYAWO PICK UP AND DROP PASSENGERS, LEAVE D1867 AND TURN LEFT TO D1869 PICK AND DROP PASSENGERS, PROCEED AND TURN RIGHT TO KWAMASHAYA TAXI RANK DROP AND PICK PASSENGERS RETURN TO PONGOLA USING THE SAME ROUTE AND PICKING AND DROPPING PASSENGERS ALONG THE ROUTE.

5)



# **GAZETTE**

LGKZNG08-2021-JUN **REGION: ALL** 

1) Application Number: APP0120465

**ID NO.** NOT APPLICABLE

3)

Applicant: HJ SITHOLE ID NO. 5906170629086 Association: IKHWEZI LOCAL AND LONG DISTANCE TA

- 2) Gazette Number: LGKZNG08-2021-JUN
  - **Applicant Address:** PO BOX 1126 PONGOLA

4)

- **Existing Licence Holder Address:** 6) NOT APPLICABLE
- 7) Type of application: ADD AUTHORISATIONS/ROUTES

Existing Licence Holder: NOT APPLICABLE

Vehicle Type: MINIBUS 9) Region: ZULULAND 11)

- Operating Licence Number: LGKZN0803001106 8)
- 1 X 15 (SEATED) + 0 (STANDING) 10)
- KZNNRCBC601NS122779 PONGOLA TO PONGOLA (NTUMBANE)
  DESCRIPTION: PONGOLA TO PONGOLA (NTUMBANE) FROM PONGOLA TAXI RANK, TURN RIGHT IN TO N2 AND PROCEED TO MADANYINI PICK UP AND
  DROP OFF, PROCEED WITH N2 TO KWALUBISI PICK UP AND DROP OFF, PROCEED WITH N2 TO GODLWAYO PICK UP AND DROP OFF, PROCEED WITH
  N2 TO ITSHELEJUBA PICK UP AND DROPO OFF, CONTINUE WITH N2, LEAVE N2 AND TURN LEFT TO D1867, PROCEED TO BELGRADE PICK UP AND
  DROOP OFF, CONTINUE WITH D1867 TO KHIPHUNYAWO PICK UP AND DROP OFF, CONTINUE WITH DL 867, LEAVE D1867 AND TURN LEFT TO DL 869
  PROCEED TO KWAMASHAYA TAXI RANK AND RETURN WITH THE SAME ROUTE. 12.1



**REGION: ALL** 

1) Application Number: APP0120466

**ID NO.** NOT APPLICABLE

3) Applicant: HJ SITHOLE ID NO. 5906170629086

Association: IKHWEZI LOCAL AND LONG DISTANCE TA

2) Gazette Number: LGKZNG08-2021-JUN

4) Applicant Address: PO BOX 1126 PONGOLA

6) Existing Licence Holder Address:

NOT APPLICABLE

7) Type of application: ADD AUTHORISATIONS/ROUTES

Existing Licence Holder: NOT APPLICABLE

9) Vehicle Type: MINIBUS

5)

8) Operating Licence Number: LGKZN0803000033

10) 1 X 15 (SEATED) + 0 (STANDING)

11) Region: ZULULAND

12.1 KZNNRCBC601NS122779 - PONGOLA TO PONGOL

5)



# **GAZETTE**

LGKZNG08-2021-JUN **REGION: ALL** 

1) Application Number: APP0120468

**ID NO.** NOT APPLICABLE

3)

Applicant: HJ SITHOLE ID NO. 5906170629086 Association: IKHWEZI LOCAL AND LONG DISTANCE TA

2) Gazette Number: LGKZNG08-2021-JUN

**Applicant Address:** PO BOX 1126 PONGOLA

4)

**Existing Licence Holder Address:** 6)

NOT APPLICABLE

7) Type of application: ADD AUTHORISATIONS/ROUTES

Existing Licence Holder: NOT APPLICABLE

Vehicle Type: MINIBUS 9) Region: ZULULAND

Operating Licence Number: LGKZN0803000090 8)

1 X 15 (SEATED) + 0 (STANDING) 10)

11) 12.1



**REGION: ALL** 

3)

Applicant: MJ NDLANGAMANDLA ID NO. 5910245412080 Association: IKHWEZI LOCAL AND LONG DISTANCE TA

**Existing Licence Holder:** NOT APPLICABLE **ID NO.** NOT APPLICABLE 5)

Type of application: ADD AUTHORISATIONS/ROUTES 7)

Vehicle Type: MINIBUS 9)

Region: ZULULAND 11)

2) Gazette Number: LGKZNG08-2021-JUN

**Applicant Address:** PO BOX 520 PHONGOLA 4)

3170

**Existing Licence Holder Address:** NOT APPLICABLE 6)

Operating Licence Number: LGKZN0803001290 8)

1 X 15 (SEATED) + 0 (STANDING) 10)

12.1



**REGION: ALL** 

1) Application Number: APP0120659 3)

Applicant: MJ NDLANGAMANDLA ID NO. 5910245412080 Association: IKHWEZI LOCAL AND LONG DISTANCE TA

**Existing Licence Holder:** NOT APPLICABLE **ID NO.** NOT APPLICABLE 5)

Type of application: ADD AUTHORISATIONS/ROUTES 7)

Vehicle Type: MINIBUS 9)

Region: ZULULAND 11)

Gazette Number: LGKZNG08-2021-JUN 2)

**Applicant Address:** PO BOX 520 PHONGOLA 4)

3170

**Existing Licence Holder Address:** NOT APPLICABLE 6)

Operating Licence Number: LGKZN0803000891 8)

1 X 15 (SEATED) + 0 (STANDING) 10)

KZPRERC2796981 - PONGOLA TO NTUMBANE (KWAMASHAYA TAXI RANK)
FROM PONGOLA TAXI RANK, TURN RIGHT INTO N2 AND PROCEED TO MADANYINI PICK UP AND DROP PASSENGERS, PROCEED WITH N2 TO
KWALUBISI PICK UP AND DROP PASSENGERS, PROCEED WITH N2 TO GODLWAYO PICK UP AND DROP PASSENGERS, PROCEED WITH N2 TO
ITSHELEJUBA PICK UP AND DROP PASSENGERS CONTINUE WITH N2, LEAVE N2 AND TURN LEFT TO D1867 TO BELGRADE PICK UP AND DROP
PASSENGERS, CONTINUE WITH D1867 TO KHIPHUNYAWO PICK UP AND DROP PASSENGERS, LEAVE D1867 AND TURN LEFT TO D1869 PICK AND DROP
PASSENGERS, PROCEED AND TURN RIGHT TO KWAMASHAYA TAXI RANK DROP AND PICK PASSENGERS RETURN TO PONGOLA USING THE SAME 12.1 ROUTE AND PICKING AND DROPPING PASSENGERS ALONG THE ROUTE.



1) Application Number: APP0120880

 Applicant: K MKHONZA ID NO. 7507155333088

Association: IKHWEZI LOCAL AND LONG DISTANCE TA

5) Existing Licence Holder: NOT APPLICABLE ID NO. NOT APPLICABLE

7) Type of application: ADD AUTHORISATIONS/ROUTES

9) Vehicle Type: MINIBUS

11) Region: ZULULAND

2) Gazette Number: LGKZNG08-2021-JUN

4) Applicant Address: PO BOX 584 PONGOLA 3170

6) Existing Licence Holder Address: NOT APPLICABLE

8) Operating Licence Number: LGKZN0803001114

10) 1 X 15 (SEATED) + 0 (STANDING)

12.1 KZNNRCBC601NS122779 - PONGOLA TO PONGOLA (NTUMBANE)
DESCRIPTION: PONGOLA TO PONGOLA (NTUMBANE) FROM PONGOLA TAXI RANK, TURN RIGHT IN TO N2 AND PROCEED TO MADANYINI PICK UP AND
DROP OFF, PROCEED WITH N2 TO KWALUBISI PICK UP AND DROP OFF, PROCEED WITH N2 TO GODLWAYO PICK UP AND DROP OFF, PROCEED WITH
N2 TO ITSHELEJUBA PICK UP AND DROOP OFF, CONTINUE WITH N2, LEAVE N2 AND TURN LEFT TO D1867, PROCEED TO BELGRADE PICK UP AND
DROOP OFF, CONTINUE WITH D1867 TO KHIPHUNYAWO PICK UP AND DROP OFF, CONTINUE WITH DL 867, LEAVE D1867 AND TURN LEFT TO DL 869
PROCEED TO KWAMASHAYA TAXI RANK AND RETURN WITH THE SAME ROUTE.

1)



## GAZETTE LGKZNG08-2021-JUN

**REGION: ALL** 

3) Applicant: K MKHONZA ID NO. 7507155333088 Association: IKHWEZI LOCAL AND LONG DISTANCE TA

Association: IKHWEZI LOCAL AND LONG DISTANCE 1

5) Existing Licence Holder: NOT APPLICABLE ID NO. NOT APPLICABLE

Application Number: APP0120883

7) Type of application: ADD AUTHORISATIONS/ROUTES

9) Vehicle Type: MINIBUS

11) Region: ZULULAND

2) Gazette Number: LGKZNG08-2021-JUN

4) Applicant Address: PO BOX 584 PONGOLA 3170

6) Existing Licence Holder Address: NOT APPLICABLE

8) Operating Licence Number: LGKZN0803001145

10) 1 X 15 (SEATED) + 0 (STANDING)

KZNNRCBC601NS122779 - PONGOLA TO PONGOLA (NTUMBANE)
DESCRIPTION: PONGOLA TO PONGOLA (NTUMBANE) FROM PONGOLA TAXI RANK, TURN RIGHT IN TO N2 AND PROCEED TO MADANYINI PICK UP AND DROP OFF, PROCEED WITH N2 TO TO HOSPICE WITH N2 TO TISHELEJUBA PICK UP AND DROP OFF, CONTINUE WITH N2, LEAVE N2 AND TURN LEFT TO D1867, PROCEED TO BELGRADE PICK UP AND DROP OFF, CONTINUE WITH D2 TO TISHELEJUBA PICK UP AND DROPO OFF, CONTINUE WITH D1867 TO KHIPHUNYAWO PICK UP AND DROP OFF, CONTINUE WITH D1867 AND TURN LEFT TO D1 869 PROCEED TO KWAMASHAYA TAXI RANK AND RETURN WITH THE SAME ROUTE.



LGKZNG08-2021-JUN REGION: ALL

1)	Application Number: APP0129410	2)	Gazette Number: LGKZNG08-2021-JUN
3)	Applicant: BR MBATHA ID NO. 5901145496083	4)	Applicant Address: PO BOX 647
	Association: HLUHLUWE L.AND L.DIST. TAXI OWNERS ASS.		HLUHLUWE
			KWAZULU-NATAL 3960
5)	Existing Licence Holder: MD DUMISA	6)	Existing Licence Holder Address:
	<b>ID NO.</b> 7204115829088		P.O. BOX 414 HLUHLUWE
			KWAZULU-NATAL
			0000
7)	Type of application: NORMAL TRANSFER	8)	3960 Operating Licence Number: LGKZN0603000868
7) 9)	Vehicle Type: MINIBUS	10)	1 X 14 (SEATED) + 0 (STANDING)
11)	Region: UMKHANYAKUDE	10)	1 X 14 (SEATED) + 0 (STANDING)
<u> </u>	<del>-</del>		
12.1	2207TM2207XJ10146450 - HLUHLUWE TO EMPANGENI. FROM HLUHLUWE TURN RIGHT ONTO R22 ROAD PASS MKONGE FARM, TUR	RNIEFT	ONTO N2 ROAD PROCEED TO MILIBA KWAMSANE MEOLOZI
	MBONAMBI AREA, TURN RIGHT ONTO D249 NSELENI ROAD, PROCEED ONT RIVER, TURN RIGHT ONTO R102 ROAD, PASS EMPANGENI RAIL AND BACK.		
12.2	2207TM2207TM00146454 - NHLWATHI TO HLUHLUWE TAXI RANK.		
	FROM NHLWATHI CLINIC P451 ROAD PASS TEBHA, MATSHAMHLOPHE, KWE AND PASS ZIFUNDENI MACABUZELA AND TURN LEFT AT NGANWINI ONTO F N2 ROAD PROCEED AND PASS MKONGE FARM TO HLUHLUWE TAXI RANK /	R22 ROAI	PASS SIMOLO AREA TREE LODGE UMZINENE RIVER AND CROSS
12.3	2207TM21007X10146456 - HLUHLUWE TAXI RANK TO HLABISA.		
	FROM HLUHLUWE TAXI RANK TURN RIGHT TO PROCEED TO R22 ROAD PAS	S MKON	GE FARM AND CROSS N2 ROAD PASS TREE LODGE KWASIMOLO
	AND TURN RIGHT ONTO P475 ROAD PASS ZIEUNDENI SCHOOL NGOODINI A LEFT ONTO P475 PASS NHLWATHI CLINIC, PROCEED AND PASS SOKESIMBI HLABISA HOSPITAL TO HLABISA TAXI RANK AND RETURN THE SAME ROUTI	REA, EZ	IBAYENI TRIBAL, PASS KWESAMATHONGA, KWATEBA AND TURN
12.4	2207TM22076I10146457 - HLUHLUWE TAXI RANK TO NONGOMA TAXI RANK.		
	FROM HLUHLUWE TURN RIGHT TO R22 ROAD PASS MKONGE FARM AND CF ZIFUNDENI NGODINI AREA ZIBAYENI TRIBAL, MTHWADLANA STORE, EVUKA ROAD PASS MVULAZI AREA, BHEKUMTHETHWA, IMONA RIVER TO NONGOM	NE AREA	A CROSS IWELA RIVER AND PROCEED TURN RIGHT ONTO R618
12.5	2207TM22077Z10146461 - HLUHLUWE TO MBAZWANA	IA TANTI	AND RETURN TO THE SAME ROOTE.
	FROM HLUHLUWE TAXI RANK TURN LEFT ONTO R22 ROAD PASS HLUHLUWE RAILWAY TURN RIGHT & PROCEED ONTO R22 ROAD. PASS FALSE BAY, KWAKAAS, MDUKU, AND MNQOBOKAZI PASS LOWER MKUZE RIVER PROCEED ONTO R22 ROAD TO MBAZWANE TAXI RANK AND RETURN TO THE SAME ROUTE.		
12.6	2207TM22074410146449 - HLUHLUWE TO MTUBATUBA.		
	FROM HLUHLUWE TOWN, TURN RIGHT INTO R22 ROAD, PASS MKONGE FAR CHARTERS CREEK, SHIKISHELA AREA, TURN LEFT ONTO R618 ROAD TO M		
12.7	2207TM2207TM00146462 - MNQOBOKAZI TO HLUHLUWE TAXI RANK		
	FROM MNQOBOKAZI INTO R22 ROAD PASS KWAGIBA SCHOOL, EMADOLWE RIVER, KWAKAAS FARM, FALSE BAY TO HLUHLUWE TOWN AND RETURN TO		
12.8	2207TM2207TM00146463 - NOMPONDO TO HLUHLUWE TAXI RANK.		
	FROM NOMPONDO STORE ONTO D856 PASS NCEMANE TURN ONTO R22 RC	AD PRO	CEED AND PASS MAZINYWENI, KWABHEJANE, MGANWINI
	KWASIMOLO AND CROSS UM ZINENE RIVER PASS TREE LODGE AND CROS ROUTE.	S N2 RO	AD MKONGE FARM TO HLUHLUWE AND RETURN TO THE SAME
12.9	2207TM22074410051954 - HLUHLUWE TO MTUBATUBA		
	FROM HLUHLUWE TOWN, TURN RIGHT INTO R22 ROAD, PASS MKONGE FAR CHARTERS CREEK, SHIKISHELA AREA, TURN LEFT ONTO R618 ROAD TO M		
12.10	2207TM2207XJ10051955 - HLUHLUWE TO EMPANGENI		
	FROM HLUHLUWE TURN RIGHT ONTO R22 ROAD PASS MKONGE FARM, TUR	RN LEFT	ONTO N2 ROAD PROCEED TO MTUBA. KWAMSANE. MFOLOZI.
	MBONAMBI AREA, TURN RIGHT ONTO D249 NSELENI ROAD, PROCEED ONT RIVER, TURN RIGHT ONTO R102 ROAD, PASS EMPANGENI RAIL AND BACK.		
12.11	2207TM2206LS10051956 - HLUHLUWE TO DURBAN FROM HLUHLUWE TOWN, USING THE SAME ROUTE AS ABOVE ON N2 ROAD TURN LEFT ONTO R66 ROAD. GINGINDLOVU PROCEED TO DOKODWENI. TU	, PASS E	EMPANGENI RAIL, DLANGEZWA, ON R102 ROAD PASS MTHUNZINI IT ONTO N2 ROAD. TURN LEFT TO TUGELA PLAZA AND RIGHT
	ONTO 258 ROAD MADADENI, PROCEED TO N2 ROAD, TURN RIGHT ONTO R7 PASS ESHAKA VILLAGE, PROCEED ONTO M4 ROAD BALLITO, PROCEED ON	4 ROAD,	TURN RIGHT ONTO D233 ROAD, PROCEED ONTO R102 ROAD,
12.12	2207TM2207TM00051957 - HLUHLUWE TO MKUZE FROM HLUHLUWE TOWN, TURN ONTO R22 ROAD, TURN LEFT ONTO N2 ROATAXI RANK AND BACK.	AD, PASS	S NGWENI, MHLOSINGA, BAYALA, TURN RIGHT ONTO TO MKHUZE
12.13			
	ROAD, PASS EMELO, BETHAL, KINROSS, LEANDRA, TURN LEFT ONTO R29 F PLAZA, PROCEED AND PASS GERMISTON, TURN LEFT ONTO N3 ROAD, TUR STREET, TURN RIGHT ONTO DEVILLIERS STREET, LEFT ONTO WANDERERS	ROAD, TU	JRN RIGHT ONTO N17 ROAD, PASS SPRINGS, BRAKPAN TOLL DNTO N17 ROAD PASS CLEVELAND, TURN LEFT ONTO RISSIK



**REGION: ALL** 

12.14	2207TM2206LS10146451 - HLUHLUWE TO DURBAN
12.17	2207 Milebook of the office of
	FROM HLUHLUWE TOWN, USING THE SAME ROUTE AS ABOVE ON N2 ROAD, PASS EMPANGENI RAIL, DLANGEZWA, ON R102 ROAD PASS MTHUNZINI TURN LEFT ONTO R66 ROAD, GINGINDLOVU PROCEED TO DOKODWENI, TURN RIGHT ONTO N2 ROAD, TURN LEFT TO TUGELA PLAZA AND RIGHT ONTO 258 ROAD MADADENI, PROCEED TO N2 ROAD, TURN RIGHT ONTO R74 ROAD, TURN RIGHT ONTO D233 ROAD, PROCEED ONTO R102 ROAD, PASS ESHAKA VILLAGE, PROCEED ONTO M4 ROAD BALLITO, PROCEED ONTO N2 ROAD, PASS M43 ROAD TONGAAT, TURN LEFT ONTO M41 ROAD, UMHLANGA ROCKS, RIGHT TO M17 ROAD BEREA CENTRE AND BACK
12.15	2207TM22077Z10146452 - HLUHLUWE TO MKUZE
	FROM HLUHLUWE TOWN, TURN ONTO R22 ROAD, TURN LEFT ONTO N2 ROAD, PASS NGWENI, MHLOSINGA, BAYALA, TURN RIGHT ONTO ROAD TO MKHUZE TAXI RANK AND BACK
12.16	2207TM1205GJ10146453 - HLUHLUWE TO GAUTENG
	FROM HLUHLUWE TOWN, TURN RIGHT ONTO R22 ROAD, TURN RIGHT ONTO N2 ROAD, PASS MKUZE, PONGOLA, PIET RETIEF, PROCEED ONTO R29 ROAD, PASS EMELO, BETHAL, KINROSS, LEANDRA, TURN LEFT ONTO R29 ROAD, TURN RIGHT ONTO N17 ROAD, PASS SPRINGS, BRAKPAN TOLL PLAZA, PROCEED AND PASS GERMISTON, TURN LEFT ONTO N3 ROAD, TURN LEFT ONTO N17 ROAD PASS CLEVELAND, TURN LEFT ONTO RISSIK STREET, TURN RIGHT ONTO DEVILLIERS STREET, LEFT ONTO WANDERERS STREET, ENTERING PARK CITY RANK AND RETURN
12.17	KZNNRCBC601NS114874 - HLUHLUWE TO MAKHOWE
	FROM HLUHLUWE TAXI RANK TURN RIGHT INTO R22 ROAD PASS MKHONGO FARM CROSS N2 PASS THREE LODGE, PASS MZINENE RIVER, TURN RIGHT INTO P470 PAS ECHIBINI CHURCH, PASS HLUHLUWE PRIMARY SCHOOL PICK AND DROP, TURN RIGHT INTO D1917 GO STRAIGHT PASS ZINTAMBENE SCHOOL, THE ROAD IS LIKE A CIRCLE UNTIL YOU JOINT P47O AGAIN TURN LEFT INTO MAKHOWE PICK AND DROP AND RETURN USING THE SAME ROUTE TO HLUHLUWE TAXI RANK.
12.18	KZNNRCBC601NS114905 - HLUHLUWE TO NIBELA
	FROM HLUHLUWE TAXI RANK TURN LEFT INTO MAIN ROAD AND TURN LEFT INTO R22 TURN LEFT ON THE CIRCLE PASS BUILD IT SHOP THEN TURN RIGHT AND PROCEED WITH R22, PASS RAILWAY LINE, PASS UMZINENE RIVER GO STRAIGHT PICK AND DROP PASS KASI FARM, PASS BHICAYI RIVER, TURN RIGHT INTO D675 PASS MDUKU CLINIC STRAIGHT PICK AND DROP AND RETURN USING THE SAME ROUTE.
12.19	KZNNRCBC601NS114936 - HLUHLUWE TO GABADELA
	FROM HLUHLUWE TAXI RANK TURN LEFT INTO MAIN ROAD AND TURN RIGHT INTO R22 PASS MKONGE FARM CROSS N2 ROAD, TREE LODGE AND TURN RIGHT ON TOP 470 ROAD PICK UP AND DROP PASSENGERS PASS ECHIBINI CHURCH PROCEED PASS UMZINENE RIVER, HLUHLUWE PRIMARY SCHOOL, PASS EMAKHOWE CLINIC EMAKHOWE STORE, PICK AND DROP PROCEED TO GABADELA PRIMARY SCHOOL AND RETURN TO THE SAME ROUTE TO HLUHLUWE TAXI RANK.
12.20	KZNNRCBC601NS114967 - HLUHLUWE TO KWAMTHOLE
	FROM HLUHLUWE TAXI RANK PICK UP PASSENGERS TURN RIGHT INTO R22 PASS MKONGE FARM, CROSS N2ROAD PASS TREE LODGE, TURN LEFT INTO PASS MACABUZELA RIVER, EZIFUNDENI SCHOOL PICK AND DROP PASSENGERS, PROCEED TO NGODINI, EZIBAYENI TRIBAL TURN LEFT INTO P451 ROAD PICK AND DROP PASSENGERS PASS KWALANGA STORE, PASS OPHINDISWENI AREA, MANSIYA SCHOOL TO EMPANZAKAZI AREA PICK AND DROP PASSENGERS AND RETURN THE SAME ROUTE.
12.21	KZNNRCBC601NS114998 - HLUHLUWE TO EMPANZAKAZI
	FROM HLUHLUWE TAXI RANK PICK UP PASSENGERS TURN RIGHT INTO R22 ROAD PASS MKONGE FARM, CROSS N2 ROAD, PASS TREE LODGE, TURN RIGHT INTO P745 ROAD PASS MACABUXELA RIVER, EZIFUNDENI SCHOOL, PICK UP AND DROP PASSENGERS, PROCEED TO NGODINI, EZIBAYENI TRIBAL TURN LEFT INTO P451 ROAD PICK UP AND DROP PASSENGERS PASS KWALANGA STORE, PASS OPHINDISWENI AREA, MANSIYA SCHOOL TO EMPANZAKAZI AREA PICK AND DROP PASSENGERS AND RETURN USING THE SAME ROUTE.
12.22	KZNNRCBC601NS115029 - HLUHLUWE TO KWAJOBE
	FROM HLUHLUWE TAXI RANK PICK UP PASSENGERS TURN LEFT INTO R22 ROAD PASS RAILWAY STATION TURN RIGHT ON TO R22 PASS FALSE BAY ROAD, KWAKAAS FARM ISIBHAYI RIVER, PASS MDUKU TRIBAL, MNQOBOKAZI TRIBAL, CROSS LOWER MKHUZE RIVER, TURN LEFT ON TO DG20 ROAD PICK AND DROP PASSENGERS PASS EZINESHE TRIBAL, CEZWANE AREA TO KWAJOBE AREA PICK UP AND DROP PASSENGERS AND RETURN WITH THE SAME ROUTE TO HLUHLUWE TAXI RANK.
12.23	KZNNRCBC601NS115060 - HLUHLUWE TO NKUNDUSI
	FROM HLUHLUWE TAXI RANK PICK UP PASSENGERS TURN LEFT INTO R22 ROAD AND TURN RIGHT ONTO P27 PASS BONAMANZI LODGE, PASS DUM AZULU LODGE CROSS HLUHLUWE RIVER PROCEED TO EQAKWINI SCHOOL ONTO D1922 ROAD PICK AND DROP PASSENGERS TO NKUNDUSI AND MAKE A U-TURN ON TO P495 ROAD, TURN LEFT ONTO N2 ROAD, TURN LEFT INTO D1 23 ROAD PASS KWAMSHENGU FARM PICK AND DROP PASSENGERS AND TURN INTO P27 ROAD PASS UMZINENE RIVER USING THE SAME ROUTE TO HLUHLUWE TAXI RANK.



LGKZNG08-2021-JUN **REGION: ALL** 

Applicant: GE MAHLOBO 3) ID NO. 8107176009087

Association: MOLWENI WYEBANK TAXI ASSOCIATION

Existing Licence Holder: MR DLAMINI 5)

ID NO. 7808055391089

Existing Licence Holder Address: 6 ALMOND AVENUE CIRCLE GARDEN 6)

2)

4)

**WYEBANK** 3610

Applicant Address:

19 BENSON ROAD

MONTCLAIR 4037

Type of application: NORMAL TRANSFER 7)

Vehicle Type: MINIBUS 9)

8) Operating Licence Number: LGKZN1503000045

Gazette Number: LGKZNG08-2021-JUN

1 X 15 (SEATED) + 0 (STANDING) 10)

Region: DURBAN WEST 11)

12.1 2206O52206OY00047572 - MOLWENI TO HILLCREST.

FROM MOLWENI TAXI RANK TURN RIGHT TO INANDA ROAD AND TURN LEFT OLD MAIN ROAD (R103) PROCEED TO A TAXI STOP NEAR BUS TOYOTA AND THEN TURN BACK AT ASHLEY DRIVE TO HILLCREST TAXI RANK AND RETURN TO MOLWENI BY THE SAME ROUTE.

12.2 2206O52206PE00047575 - MOLWENI TO WATERFALL.

FROM MOLWENI TAXI RANK, TURN RIGHT TO INANDA ROAD AND TURN LEFT TO LINK RD AND THEN TURN RIGHT TO ROCK ROAD AND THEN TURN RIGHT INTO INANDA ROAD AND DRIVE INTO WATERFALL TAXI RANK AND THEN BACK TO MOLWENI TAXI RANK ALONG THE SAME ROUTE.

12.3 2206NE2206RK00047577 - HILL CREST TO PINETOWN

FROM HILLCREST TAXI RANK LEFT INANDA ROAD, LEFT OLD MAIN ROAD, TURN LEFT TO M13 AND TURN LEFT TO OLD MAIN ROAD AND THEN TURN RIGHT TO ANDERSON ROAD AND INTO ANDERSON ROAD TAXI RANK AND RETURN TO HILLCREST TAXI RANK.

12.4 2206O52206OY00047578 - MOLWENI TO KLOOF

> FROM MOLWENI TAXI RANK TURN RIGHT TO INANDA ROAD AND TURN LEFT TO LINK ROAD AND TURN RIGHT INTO BRIDLE ROAD AND PROCEED PAST KRANSKLOOF NATURE RESERVE PROCEED ON KLOOF FALLS ROAD INTO CHURCH ROAD TURN RIGHT INTO OLD MAIN ROAD INTO VILLAGE SHOPPING CENTRE AND RETURN.

12.5 2206O52206LS00047579 - MOLWENI TO DURBAN.

FROM MOLWENI TAXI RANK TURN RIGHT TO INANDA ROAD, LEFT OLD MAIN ROAD THEN TURN LEFT INTO M13 AND LEFT INTO N3 AT PARADISE VALLEY AND PROCEED INTO DURBAN, TURN LEFT INTO BEREA ROAD NORTH, INTO OLD DUTCH ROAD, TURN RIGHT INTO MARKET ROAD, RIGHT INTO UNIVERSITY AVENUE, RIGHT TO LANCERS ROAD, RIGHT INTO WILLS ROAD PROCEED INTO THE ALLOCATED TAXI RANK.

RETURN

FROM WILLS ROAD TAXI RANK, RIGHT INTO WARWICK AVENUE / MARKET ROAD, LEFT INTO WEST STREET, LEFT INTO RUSSEL STREET AND PROCEED DIRECTLY TO THE WESTERN FREEWAY (N3) AND RETURN TO MOLWENI TAXI RANK ALONG THE SAME ROUTE IN THE OPPOSITE

12.6 2206OZ2206PA00047581 - WYEBANK TO NEW GERMANY - PINETOWN AND RETURN.

FROM WYEBANK TAXI RANK TURN LEFT TO HILLTOP ROAD, AND TURN LEFT INTO CRESCENT THEN TURN RIGHT INTO HILLTOP ROAD, TURN RIGHT INTO WYEBANK ROAD, AND TURN LEFT INTO GLAMIS ROAD, THEN CROSS INTO SANDER ROAD AND TURN LEFT INTO CONVENTRY AVENUE AND LEF INTO SHEPSTONE ROAD, RIGHT INTO BLASE ROAD AND TURN RIGHT INTO CHELSEA AVENUE AND LEFT INTO ESCOM ROAD, LEFT VALLEY VIEW ROAD, RIGHT INTO OFFICE OF A STAPLETON ROAD, RIGHT INTO OTTO VOLEK ROAD, THEN PROCEED ON STAPLETON ROAD, RIGHT INTO OLD MAIN ROAD, RIGHT INTO SECOM ROAD, LEFT INTO SUFFERT STREET, RIGHT INTO MASON STREET, RIGHT INTO OPPENHEIMER STREET, LEFT INTO DEVON ROAD RIGHT INTO OPPENHEIMER STREET, RIGHT INTO BEVISS ROAD, LEFT INTO CHERRY ROAD, LEFT INTO HENWOOD ROAD AND TURN AROUND ON HENWOOD ROAD TO REJOIN CHERRY ROAD, LEFT INTO CHERRY ROAD, ROAD, THEN PROCEED ON MOODIE STREET, RIGHT INTO HILL STREET THEN JOIN ANDERSON ROAD AND RANK AT ANDERSON ROAD TAXI RANK AND

12.7 2206OZ2206RK00047582 - WYEBANK TO PINETOWN

> 8.1 FROM WYEBANK TAXI RANK TURN LEFT TO CIRCLE DRIVE, PROCEED AND TURN RIGHT TO ORCHID AVENUE AND TURN LEFT INTO DAISY LANE AND TURN RIGHT INTO ALMOND AVENUE AND RIGHT INTO ALOE AVENUE AND LEFT INTO CHERRY ROAD, AND TURN RIGHT INTO CIRCLE DRIVE AND RIGHT INTO WYEBANK ROAD AND TURN RIGHT INTO THUTHUKA DRIVE AND LEFT INTO WYEBANK ROAD, RIGHT INTO UMUNGA ROAD, LEFT UMUNGA ROAD RIGHT MODNI CRESCENT, LEFT UMUNGA ROAD, RIGHT WYBANK ROAD THEN TURN LEFT INTO GLAMIS ROAD AND TURN RIGHT INTO GORDON PIRRIE CRESCENT AND RIGHT INTO GLAMIS ROAD THEN TURN RIGHT INTO BOSSE STREET AND RIGHT INTO BOHMER ROAD CROSS INTO HIGH STREET, TURN RIGHT INTO CAMPBELL ROAD WHICH BECOMES GLENUGIE ROAD AND TURN RIGHT INTO KINGS ROAD AND LEFT INTO ANDERSON ROAD INTO ANDERSON ROAD TAXI RANK AND RETURN BY THE SAME ROUTE TO WYBANK TAXI RANK.

> 8.2 FROM WYBANK TAXI RANK TURN LEFT INTO UMUNGA ROAD, THEN TURN RIGHT INTO UMDONI CRESCENT AND TURN LEFT INTO UMUNGA ROAD AND LEFT INTO WYBANK ROAD AND RIGHT INTO THUTHUKA DRIVE AND LEFT INTO WYBANK ROAD, THEN LEFT INTO GLAMIS ROAD, TURN RIGHT INTO BOSSE STREET, RIGHT INTO BOHMER ROAD THEN CROSS INTO HIGH SREET AND RIGHT INTO MANORS ROAD AND RIGHT INTO DOONE ROAD, LEFT INTO BEARE DRIVE, CROSS TO JOIN FAIRVIEW CRESCENT AND RIGHT INTO FERNLEIGH ROAD LEFT INTO TYRONE SPY, RIGHT INTO PADFIELD ROAD AND LEFT INTO MANORS ROAD, TURN RIGHT INTO GLENUGIE ROAD AND TURN RIGHT INTO KINGS ROAD AND LEFT INTO ANDERSON ROAD INTO ANDERSON ROAD TAXI RANK AND RETURN BY THE SAME ROUTE TO WYBANK TAXI RANK.

8.3 FROM WYBANK TAXI RANK TURN RIGHT INTO DAHLIA DRIVE, RIGHT INTO ZAMOKUHLE ROAD AND TURN RIGHT INTO ROCK AND TURN RIGHT INTO WYBANK ROAD, RIGHT INTO MARIEVALE DRIVE AND TURN RIGHT INTO KRANTZVIEW ROAD AND TURN LEFT INTO EDWIN SWALES ROAD AND PROCEED INTO KLOOFLANDS ROAD AND LEFT INTO BUCKINGHAM ROAD AND LEFT INTO EMOLWENI ROAD AND RIGHT INTO DOAD PIENAAR ROAD, LEFT INTO DOUGLAS ROAD AND TURN LEFT INTO ABELIA ROAD AND RIGHT INTO INPANGELE ROAD, TURN LEFT INTO ABELIA ROAD AND RIGHT INTO PIONEER ROAD, PROCEED TO WILLINGDON AVENUE TURN RIGHT INTO PIONEER ROAD, PROCEED INTO OLD MAIN ROAD, AND TURN LEFT INTO VILLAGE ROAD LEFT INTO M13 AND TURN LEFT INTO OLD MAIN ROAD AND RIGHT INTO ANDERSON ROAD INTO ANDERSON TAXI RANK AND PRETIDEN BY THE SAME POLITE TO WYBANK TAXI PANK RETURN BY THE SAME ROUTE TO WYBANK TAXI RANK



12.8	2206OZ2206R400049196 - WYEBANK AND WESTMEAD.
	FROM WYEBANK TAXI RANK TURN RIGHT INTO FANNIN ROAD, PROCEED TO UMGABABA ROAD AND TURN BACK BY THE SAME ROAD AND TURN RIGHT INTO WYEBANK ROAD, PROCEED TO PIONEER ROAD, TURN LEFT INTO M13 AND RIGHT INTO RICHMOND ROAD, TURN RIGHT TO TRAFFORD ROAD, HILLCLIMB ROAD INTO GOODWOOD ROAD, PROCEED TO P.M.C. GROUP AND RETURN BY THE SAME ROUTE AND TURN RIGHT INTO HILLCLIMB ROAD, TURN LEFT INTO SUKUZA ROAD, TURN RIGHT INTO KYLAMI ROAD, TURN LEFT INTO CIRCUIT ROAD AND TURN LEFT INTO MALCOLM ROAD, TURN RIGHT INTO ALBERT ROAD, TURN LEFT INTO WESTMEAD ROAD AND TURN LEFT INTO RICHMOND ROAD, CROSS INTO OLD MAIN ROAD AND TURN RIGHT INTO ANDERSON ROAD INTO ANDERSON ROAD TAXI RANK AND RETURN TO WYEBANK ALONG THE SAME ROUTE.
12.9	2206OZ21004R00049197 - WYEBANK TO DURBAN.
	FROM MOLWENI TAXI RANK PROCEED BY WYBANK ROAD, TURN LEFT INTO GLAMIS ROAD, CROSS TO SANDER ROAD, TURN LEFT INTO CONVENTRY AVENUE, TURN RIGHT INTO SHEPSTONE ROAD, TURN LEFT INTO OLD MAIN ROAD, TURN RIGHT INTO STAPLETON ROAD, LEFT INTO M13 JOIN N3 TOWARDS DURBAN, LEFT INTO BEREA ROAD NORTH, PROCEED TO JOIN OLD DUTCH ROAD, RIGHT INTO MARKET ROAD, RIGHT INTO UNIVERSITY AVENUE, RIGHT INTO LANCERS LANE, RIGHT INTO WILLS ROAD AND RANK AT WILLS ROAD TAXI RANK. RETURN ALONG WARWICK AVENUE/MARKET ROAD, LEFT INTO WEST STREET, LEFT INTO RUSSEL STREET AND PROCEED DIRECTLY INTO WESTERN FREEWAY (N3)AND RETURN TO MOLWENI TAXI RANKALONG THE SAME ROUTE IN THE OPPOSITE DIRECTION.
12.10	2206RK2206RK00047568 - MOLWENI TO PINETOWN
	FROM MOLWENI TAXI RANK TURN RIGHT TO INANDA ROAD AND PROCEED PASS WATERFALL TO HILLCREST THEN TURN LEFT TO OLD MAIN ROAD AND LEFT TO M13 PROCEED AND TURN LEFT INTO OLD MAIN ROAD AND TURN RIGHT TO ANDERSON RD. INTO ANDERSON RD. TAXI RANK AND RETURN TO MOLWENI.
12.11	2206RK2206RK00047569 - MOLWENI TO NEW GERMANY
	FROM MOLWENI TAXI RANK TURN RIGHT TO INANDA ROAD PROCEED TURN LEFT OLD MAIN RD. AND TURN LEFT TO M13 AND TURN LEFT TO OLD MAIN ROAD IN PINETOWN AND TURN LEFT TO GLENUGIE RD. AND THEN TURN RIGHT TO LAUTH ROAD AND TURN LEFT TO CROMPTON STREET AND THEN LEFT TO SHEPSTONE RD. TO NEW GERMANY AND TURN AROUND AND RETURN BY THE SAME ROUTE.
12.12	2206RK2206R400047571 - MOLWENI TO WESTMEAD.
	FROM MOLWENI TAXI RANK TURN RIGHT TO INANDA RD. TURN LEFT OLD MAIN ROAD AND TURN LEFT TO M13 TURN RIGHT TO RICHMOND ROAD LEFT TO TRAFFORD ROAD LEFT TO ALEXANDER ROAD, LEFT ALEXANDER ROAD AND RETURN BY THE SAME ROUTE.



**REGION: ALL** 

1)	Application Number: APP0129778
3)	Applicant: BJ NDLOVU ID NO. 6805015322080
	Association: KWAMNYANDU TAXI OWNERS ASSOCIATION

Existing Licence Holder: NOT APPLICABLE 5) ID NO. NOT APPLICABLE

Type of application: NEW OPERATING LICENCE 7)

Vehicle Type: MINIBUS 9) 11) Region: NINGIZMU 2

Gazette Number: LGKZNG08-2021-JUN 2) **Applicant Address:** 4)

SAME AS BELOW 4031

**Existing Licence Holder Address:** NOT APPLICABLE 6)

Operating Licence Number: LGKZN1203000094 8)

1 X 15 (SEATED) + 0 (STANDING) 10)

12.1 2206QB21004R00049767 - UMLAZI SECTION Z TO DURBAN METRO

FROM Z RANK JOIN ROAD 2403 TO PHASE 4.5.6.7.8, LEFT INTO ROAD 2456 INTO ROAD 2474 AND RETURN ALONG ROAD 2456, RIGHT INTO ROAD 2403, RIGHT INTO 107159, RIGHT INTO SOUTH SPINAL ROAD, TURN INTO (MR60), UMBUMBULU ROAD TO Y SECTION PHILANI AREA AND RETURN, TURN LEFT INTO MR60, RIGHT INTO ROAD 2103 U SECTION, TURN LEFT INTO ROAD 2108, RIGHT INTO MAYIBUYE DRIVE, TURN LEFT INTO GUM TREE CRESCENT, JOIN MAYIBUYE DRIVE AND PROCEED AS PER ROUTE 5.

2206QB21004R00049765 - UMLAZI SECTION Z TO DURBAN METRO
FROM Z RANK, JOIN SPINAL ROAD, TURN RIGHT INTO SIMELNANE ROAD, TURN RIGHT INTO DINIZULU GROVE, TURN RIGHT INTO BHUBESI PLACE AA,
TURN RIGHT INTO NGWENYA GROVE, TURN RIGHT INTO BOYI SIMELANE AVENUE, LEFT INTO MUGABE ROAD, LEFT INTO SOUTH SPINAL ROAD AND 12.2 PROCEED AS PER BOUTE 5

12.3 2206QB21004R00049766 - UMLAZI SECTION Z TO DURBAN METRO

> FROM Z RANK, JOIN SOUTH SPINAL ROAD, TURN RIGHT INTO CHICAGO CRESCENT AA AND RETURN RIGHT INTO SOUTH SPINAL ROAD TO CC SECTION, SOUTH SPINAL ROAD, TURN INTO BHAMBATHA STREET, TURN INTO SHAKA CIRCLE (BB). TURN RIGHT INTO BHAMBATHA STREET, TURN LEFT INTO JEQE LN, TURN RIGHT INTO MAFUKUZELA STREET, RIGHT INTO HSQHOBOZA CRESCENT, TURN LEFT INTO MYANDU ROAD, TURN RIGHT INTO NANDI ROAD, LEFT INTO MAFUKUZELA STREET, RIGHT INTO JEGE LN, LEFT INTO SOUTH SPINAL ROAD AND PROCEED AND PROCEED AS PER ROUTE 5.



LGKZNG08-2021-JUN REGION: ALL

1) Application Number: APP0129838

3) Applicant: KE NTOMBELA ID NO. 6002195779087

ID NO. 6002195779087

Association: KWA-MASHU TAXI OWNERS ASSOCIATION

2) Gazette Number: LGKZNG08-2021-JUN

4) Applicant Address: H 913 NYALA ROAD KWAMASHU KWAZULU NATAL

4360

5) Existing Licence Holder: TW MKHIZE

**ID NO.** 6308285847084

6) Existing Licence Holder Address:

H913 NYALA ROAD KWAMASHU

7) Type of application: NORMAL TRANSFER

8) Operating Licence Number: LGKZN1403002753

9) Vehicle Type: MINIBUS

11) Region: GREATER NORTH

10) 1 X 13 (SEATED) + 0 (STANDING)

12.1 2206UW2206RK00048170 - KWA-MASHU TO PINETOWN

MALANDELA ROAD, INANDA ROAD, INANDA HIGHWAY, RIGHT INTO THE M19, ALONG M19,LEFT INTO SHEPSTONE ROAD, INTO BEVISS ROAD, RIGHT INTO OLD MAIN ROAD (M31),LEFT INTO CROMPTON STREET, RIGHT INTO HILL STREET AND PROCEED TO THE TAXI RANK IN HILL STREET.

12.2 2206UB21004R00048164 - FROM KWAMASHU SECTIONS C,D,& B,K & J AND L & M TO DURBAN

2.1 C, D & B:

UBUBANE ROAD, RIGHT INTO ISIGWEGWE ROAD, INTO ISIPINGO ROAD, LEFT INTO AMANZIMTOTI ROAD, LEFT INTO MALANDELA ROAD, INTO INANDA ROAD, INTO INANDA HIGHWAY, RIGHT INTO N2, INTO WESTERN FREEWAY (N3) ALONG WESTERN FREEWAY (N3), LEFT TO BEREA ROAD NORTH, OLD DUTCH ROAD, ALICE STREET, RIGHT INTO GREY STREET, LEFT INTO COMMERCIAL, LEFT INTO FIELD TO SOLDIER'S WAY TAXI RANK.

AI TERNATIVEI Y

FROM COMMERCIAL ROAD, RIGHT GARDNER STREET, RIGHT INTO PINE STREET INTO WESTERN FREEWAY.

ALTERNATIVELY.

MALANDELA ROAD, M25, N2, INTO WESTERN FREEWAY (N3).

2.2 K & J

NKONJANE ROAD, LEFT INTO SIGWACA ROAD, RIGHT INTO PHOTHWE ROAD, RIGHT INTO MPANGELE ROAD, LEFT INTO MCAKA ROAD, LEFT INTO MKHIWANE ROAD, RIGHT INTO NYALA ROAD, INTO UNDLONDLO ROAD, RIGHT INTO MALANDELA ROAD, INANDA ROAD, INTO INDANDA HIGHWAY, RIGHT INTO N2 INTO WESTERN FREEWAY (N3) EAST BOUND, ALONG TO WESTERN FREEWAY (N3), LEFT TO BEREA ROAD NORTH,INTO OLD DUTCH ROAD, ALICE STREET, RIGHT INTO GREY STREET, LEFT INTO COMMERCIAL, LEFT INTO FIELD, TO SOLDIER'S WAY TAXI RANK.

ALTERNATIVELY

FROM COMMERCIAL ROAD, RIGHT INTO GARDNER STREET, RIGHT INTO PINE STREET TO WESTERN FREEWAY.

ALTERNATIVELY.

MALANDELA ROAD, M25, N2, INTO WESTERN FREEWAY (N3).

2.3. L & M

BHEJANE ROAD, RIGHT INTO HLOBANE ROAD, LEFT INTO LUTHULI ROAD, RIGHT INTO ZULU ROAD, LEFT INTO NTOMBELA ROAD, RIGHT INTO MALANDELA ROAD, INTO INANDA ROAD, INTO INANDA HIGHWAY, RIGHT INTO N2 WESTERN FREEWAY (N3) EAST BOUND, ALONG TO WESTERN FREEWAY (N3), LEFT TO BEREA ROAD, INTO OLD DUTCH ROAD, ALICE STREET, RIGHT INTO GREY STREET, LEFT INTO COMMERCIAL, LEFT INTO FIELD STREET, TO SOLDIER'S WAY TAXI RANK.

ALTERNATIVELY

FROM COMMERCIAL ROAD, RIGHT INTO GARDNER STREET, RIGHT INTO PINE STREET TO WESTERN FREEWAY.

AI TERNATIVEI Y

MALANDELA ROAD, M25, N2, INTO WESTERN FREEWAY (N3).

ALTERNATIVELY

NYALA ROAD, LEFT INTO PHITHI, INTO MDONI ROAD, NYALA, INTO MBONDWE ROAD, RIGHT INTO SIBISI ROAD, INTO MKHWANAZI ROAD, LEFT INTO MAKHATHINI ROAD, LEFT INTO MLANGENI ROAD, LEFT INTO NTOMBELA ROAD INTO INANDA ROAD, INTOINANDA HIGHWAY, RIGHT INTO N2 INTO WESTERN FREEWAY, (N3) EAST BOUND, ALONG TO WESTERN FREEWAY (N3) LEFT TO BEREA ROAD NORTH, INTO OLD DUTCH ROAD, ALICE STREET, RIGHT INTO GREY STREET, LEFT INTO COMMERCIAL, LEFT INTO FIELD STREET, TO SOLDIER'S WAY TAXI RANK.

ALTERNATIVELY.

FROM COMMERCIAL ROAD, RIGHT INTO GARDNER STREET, RIGHT INTO PINE STREET TO WESTERN FREEWAY.

ALTERNATIVELY.

MALANDELA ROAD, M25, N2 INTO WESTERN FREEWAY (N3).

12.3 2206UW2206UW00048169 - KWA-MASHU TO STANGER

FROM APPROVED TAXI RANK IN KWA-MASHU TO APPROVED TAXI RANK IN STANGER TO VERULAM ALONG MALANDELA ROAD, RIGHT INTO M25, LEFT INTO THE N2, ALONG THE N2 LEFT INTO M41, ALONG THE M41 RIGHT INTO WICK STREET, LEFT INTO IRELAND STREET, RIGHT INTO WICK STREET, RIGHT INTO R102, PROCEED ALONG R102, PROCEED ALONG R102 TO STANGER DIRECT AND RETURN.



**REGION: ALL** 

2206UW2206UW00049427 - CONDITIONS:

1. PASSENGERS MAY BE PICKED UP AND /OR SET DOWN ONLY AT DESIGNATED TAXI RANKS OR TAXI STOPS, WHICH SHALL EXCLUDE BUS STOPS.

2. ENTRY OR RANKING ON PRIVATE PROPERTY IS NOT PERMITED WITHOUT THE WRITTEN PERMISSION OF THE LANDLORD, A COPY OF WHICH MUST BE SUPPLIED TO THE BOARD.

3. WITHOUT HAVING ENTERED INTO AN AGREEMENT WITH OTHER OPERATORS ON A COMMON ROUTE AS CONTEMPLATED BY SECTION 88(2)(B)OF ACT 22 OF 2000, THE PICKING UP OR SETTING DOWN OF PASSENGERS ON SUCH ROUTE IS NOT PERMITTED. A COPY OF SUCH AGREEMENT MUST BE SUPPLIED TO THE BOARD.

BE SUPPLIED TO THE BOARD.

4. A RANKS, WHETHER ON-STREET OR OFF-STREET, ONLY THE TAXIS THAT CAN BE ACCOMODATED IN THE DEMARCATED AREA MAY OCCUPY THE RANK. EXCESS VEHICLES MUST HOLD ELSEWHERE.

5. RANK PERMITS OR LETTERS OF AUTHORITY MUST BE PRODUCED IN RESPECT OF ALL RANKS IN MUNICIPAL AREA, IN PARTICULAR MAJOR TOWNS AND CITIES AND IN PARTICULAR INTER-PROVINCIAL DESTINATIONS.

6. THE ALLOCATION OF ANY ROUTE OR PORTION OF A ROUTE IS SUBJECT TO THE CONDITION THAT IT HAS BEEN APPROVED AND ALLOCATED IN GOOD FAITH AND THAT SUCH ROUTE WILL BE INVALID SHOULD IT TRANSPIRE THAT THE ROUTE OR PORTION THEREOF WILL, OR HAS CAUSED CONFLICT DUE TO IT HAVING BEEN APPROVED BASED ON INCORRECT OR FALSE INFORMATION SUPPLIED TO THE BOARD OR AS A RESULT OF AN ERRORS. IN SUCH INSTANCE THE OPERATING LICENCE MUST BE RETURNED TO THE BOARD FOR CORRECTION.

7. THE VEHICLE MUST BE COVERED BY MOTOR VEHICLE INSURANCE AS WELL AS PERSONAL LIABILITY INSURANCE



REGION: ALL

1)	Application Number: APP0129856	2)	Gazette Number: LGKZNG08-2021-JUN
3)	Applicant: TS ZONDO ID NO. 9710215402087	4)	Applicant Address: PO BOX 71
	Association: AMANGWE-BHEKUZULU TAXI ASSOCIATION		LOSKOP 3330
5)	Existing Licence Holder: LTM ZONDO ID NO. 7406040484083	6)	Existing Licence Holder Address: P O BOX 71 LOSKOP KWAZULU-NATAL 3330
7)	Type of application: DECEASED TRANSFER	8)	Operating Licence Number: LGKZN0303000609
9)	Vehicle Type: MINIBUS	10)	1 X 15 (SEATED) + 0 (STANDING)
11)	Region: UTHUKELA	.0,	
12.1	2001A12202EN10053929 - LOSKOP - ESTCOURT FROM AMANGWE TAXI RANK, LOSKOP ROAD P10 VIA VOVAY ROAD A1308, C MOTEL A1310 NKOMAKAZINI VIA BLOSE D1252, MJWAELI & MOYENI D214, DI BONKUHLE HIGH SCHOOL, BATA CO GO TO KWAMDAKANE, LINDOKUHLE S' TOBROOMCLIFFE TO ALEXANDR STREET INTO TAXI RANK. FROM ESTCOUP MAYISEIA BOTTLE STORE OFF LOADING AND PICKING UP AT JAFTA STORE DLANGALALA STORE, CHOTHWANE PRIMARY SCHOOL TO AMANGWE TAXI	ANGALA TORE, JA T TOWN LINDOK	NA STORE, CHOTHWANE PRIMARY SCHOOL, MDUNTSHINI, IFTA STORE, MAYISELA BOTTLE STORE GO TO P10 I PICK UP AT TAXI RANK , ALEXANDRA STREET, JOIN P10 TO
12.2	2202EN2202EN00053932 - CHARTER SERVICE		
	FROM AMANGWE TAXI RANK TO POINTS WITHIN THE PROVINCE OF KZN ON	ILY. NO F	PICKING UP OR SETTING DOWN OF PASSENGERS EN ROUTE.
12.3	2202EN2202EN00053909 - LOSKOP TO EMMAUS FROM AMANGWE TRIBAL COURT (TAXI RANK), TAKE LEFT TO P10, LOADING TO EMMAUS HOSPITAL, OFFLOADING ONLY, TAKE RIGHT TO EMMAUS TAXI EMMAUS TAKE P1752, TURN RIGHT TO P10, STRAIGHT TO AMANGWE TRIBA	RANK, C	FFLOADING, LOADING PASSENGERS AND RETURN, FROM
12.4	2202EN2202EN00053916 - MNGONYANE TO ESTCOURT		
	FROM MNGONYAMENI PASS KWAMAQWE TURN RIGHT TO JOIN D1282, PICK BATA SHOE COMPANY, LINDOHUHLE STORE, JAFTER STORE, ROSEDALE D STREET AND ENTER ESTCOURT TAXI RANK AND RETURN ALONG THE SAMI	RYCOAT	, TESION, MERLY JOIN BROOMDIFF ROAD TO ALEXANDRA
12.5	2001A12202EN10053928 - LOSKOP TO DRAKENSBURG SUN		
	FROM APPROVED TAXI RANK IN TRIBAL COURT TURN LEFT TO JOIN D128, T MJUREYELI PRIMARY SCHOOL, BHENGU STORE AND TURN LEFT TO JOIN R TURN RIGHT TO JOIN SOUTHERN SUN ROAD.		
12.6	2202EN2202EN00053917 - NGONYAMENI TO ESTCOURT		
	FROM NGONYAMENI TAKE D1252, TURN LEFT TO VOVAYI ROAD, LOADING F BOTTLE STORE, TURN RIGHT TO P10, OFFLOADING PASSENGERS, PASS BA DRYCOTT, TENSION, MORLEGH, JOIN BROOMCLIFF ROAD TO ALEXANDRA S RETURN ALONG THE SAME ROUTE.	TA SHO	E COMPANY, LINDOKUHLE STORE, JAFTER STORE, ROSEDALE,
12.7	2001A12202EN10053912 - DRYCOTT TO ESTCOURT		
	FROM DRYCOTT TAKE P28, KWA NATHAM, TURN RIGHT D75 COTINA, PICK U SCHOOL, CLINIC, TURN RIGHT JOIN P28, SKHAKHANE STORE, BHEKUZULU I KWAMKHWANAZI STORE, NEW CANAAN SCHOOL, PASS ROSEDALE, TURN I TURN RIGHT TO MAHLUBI HIGH SCHOOL, LOADING AND OFF-LOADING PASS EPHANGWENI AND BACK JOIN P10, AGAIN LOADING AT ENNERSDALE, TURN PASSENGERS, TURN TO P10, MOORLEIGH, JOIN BROOMCLIFF ROAD, TONG HARDING STREET TO ESTCOURT HOSPITAL, TURN TO ESTCOURT TAXI RAN	PRIMARY EFT JOII SENGER I RIGHT AAT MAS IK, PICK	/ SCHOOL, JOIN LOMODE ROAD 1384/5, PICK UP PASSENGERS AT N P10, PICK UP AT DRYCOTT STORE, EMKHUNJINI AND TENSION, S, TURN BACK TO P10, TURN RIGHT TO JOIN BHONDWE TO SATABANE STORE, LOADING AND OFF-LOADING SONITE, TURN RIGHT, JOIN ALEXANDRA STREET, TURN RIGHT TO UP PASSENGERS AND LOADING PASSENGERS.
	FROM ESTCOURT TAXI RANK TURN LEFT TO ALEXANDRA STREET, JOIN BR PASSENEGSR AT MOERIGH, TENSION, DRYCOTT (CONDITION 3 TO APPLY)	OOMCLIF	FFE ROAD, TURN RIGHT TO JOIN P10, NO PICKING UP
12.8	2001A12202DH10053910 - LOSKOP TO LADYSMITH		
	FROM AMANGWE TRIBAL COURT (TAXI RANK), TAKE LEFT JOIN P10, PROCE (WINTERTON), TURN RIGHT STRAIGHT TO LADYSMITH, OFFLOADING PASSE SPRINGFIELD, JOIN R600, PROCEED TO P10, TURN RIGHT TO AMANGWE TR PASSENGERS.	NGERS,	LOADING AND RETURN, STRAIGHT TO WINTERTON, TAKE
12.9	2001A12202ER10053911 - LOSKOP TO BERGVILLE		
	FROM AMANGWE TRIBAL COURT (TAXI RANK), TAKE LEFT JOIN P10, LOADIN PASSENGERS, STRAIGHT TO BERGVILLE TAXI RANK, OFFLOADING PASSEN		TURN RIGHT TO R600, STRAIGHT PASS WINTERTON, NO LOADING
	RESTRICTION.		
	FROM BERGVILLE, NO LOADING PASSENGERS, TAKE SPRINGFIELD ROAD T TRIBAL COURT (TAXI RANK).	O WINTE	ERTON, BACK TO R600, TURN LEFT TO P10 BACK TO AMANGWE
12.10	2202EN2202EN00053913 - WHITE MOUNTAIN POLICE STATION TO ESCOURT		
	FROM WHITE MOUNTAIN POLICE STATION, TAKE P28, LOADING PASSENGEI SCHOOL, TURN RIGHT TO P10 TENSION, MORLEGH, JOIN BROOM CLIFF RO. PASSENGERS AND RETURN.		
12.11	2001A12202EF00053914 - LOSKOP TO WINTERTON		
	FROM AMANGWE TRIBAL COURT (TAXI RANK), TAKE LEFT JOIN P10, LOADIN LOADING AND OFFLOADING, LOADING AT WINTERTON AND RETURN ALONG	IG AND C	OFF LOADING, TURN RIGHT TO R600, STRAIGHT TO WINTERTON, ME ROUTE.



12.12	2202EN2202EN00053915 - NKOMOKAZINI TO ESCOURT		
	FROM NKOMOKAZINI TAKE MOTEL ROAD, TURN LEFT TO P10, OFFLOADING PASSENGERS, BATA SHOE COMPANY, LINDOKUHLE STORE, JAFTER STORE, ROSEDALE, DRYCOTT, TENSION, MORLEGH, JOIN BROOMCLIFF ROAD TO ALEXANDRA STREET TOWARDS TAXI RANK, OFFLOADING, LOADING PASSENGERS AND RETURN ALONG THE SAME ROUTE.		
12.13	2001A12202EN10053918 - ROSEDALE TO ESTCOURT		
	FROM ROSEDALE LOADING PASSENGERS, TURN RIGHT TO P10, PASS DRYCOTT, TENSION, MORLEGH, JOIN BROOMCLIFF ROAD TO ALEXANDRA STREET TOWARDS TAXI RANK, OFFLOADING, LOADING PASSENGERS AND RETURN ALONG THE SAME ROUTE.		
12.14	2202EN2202EN00053919 - KWAVALA TO ESTCOURT		
	FROM KWAVALA, MANDABENI, MADIPHINI, TURN RIGHT TO JOIN D1252, BUTHELEZI GARAGE, PICK UP PASSENGERS AND LOADING TURN RIGHT JOIN P10, OFFLOADING PASSENGERS, NO LOADING PASSENGERS AT BATA SHOE COMPANY, LINDOKUHLE STORE, JAFTER STORE, ROSEDALE, DRYCOTT, TENSION, MORLEGH, JOIN BROOMCLIFF ROAD TO ALEXANDRA STREET TOWARDS TAXI RANK, OFFLOADING, LOADING PASSENGERS AND RETURN ALONG THE SAME ROUTE.		
12.15	2202EN2202EN00053920 - MADOLOBHENI TO ESTCOURT		
	FROM MADOLOBHENI TAKE D1252, DLOTSHENI, MZONZWQANE, SIMANGAMEHLO, LOADING PASSENGERS THERE, PASS HADEBE STORE, MAGQAWE, MYANGWENI, EMADOLOBHENI, KWAVAL, MANDABENI, MADIPHINI, TURN RIGHT TO JOIN D1252, BUTHELEZI GARAGE, PICK UP PASSENGERS AND LOADING TURN RIGHT JOIN P10, OFFLOADING PASSENGERS, NO LOADING P[ASSENGERS AT BATA SHOE COMPANY, LINDOKUHLE STORE, JAFTEER STORE, ROSEDALE, DRYCOTT, TENSION, MORLEGH, JOIN BROOMCLIFF ROAD TO ALEXANDRA STREET TOWARDS TAXI RANK, OFFLOADING, LOADING PASSENGERS AND RETURN ALONG THE SAME ROUTE.		
12.16	2202EN2202EN00053921 - MANDEBENI TO ESTCOURT		
	FROM MANDABENI, MADIPHINI, TURN RIGHT TO JOIN D1252, BUTHELEZI GARAGE, PICK UP AND LOADING PASSENGERS, TURN RIGHT JOIN P10, OFFLOADING PASSENGERS, NO LOADING PASSENGERS AT BATA SHOE COMPANY, LINDOKUHLE STORE, JAFTER STORE, ROSEDALE, DRYCOTT, TENSION, MERLEGH, JOIN BROOMCLIFF ROAD TO ALEXANDRA STREET TOWARDS TAXI RANK OFFLOADING, LOADING PASSENGERS AND RETURN AND RETURN ALONG THE SAME ROUTE.		
12.17	2202EN2202EN00053922 - MAKEKENI TO ESTCOURT		
	FROM MAKEKENI TO MADIPHINI, TURN RIGHT TO JOIN D1252, BUTHELEZI GARAGE, PICK UP PASSENGERS AND LOADING PASSENGERS, TURN RIGHT JOIN P10, OFFLOADING PASSENGERS, NO LOADING PASSENGERS AT BATA SHOE COMPANY, LINDOKUHLE STORE, JAFTER STORE, ROSEDALE, DRYCOTT, TENSION, MORLEGH, JOIN BROOMCLIFF ROAD TO ALEXANDRA STREET TOWARDS TAXI RANK, OFFLOADING, LOADING PASSENGERS AND RETURN AND RETURN ALONG THE SAME ROUTE.		
12.18	2202EN2202EN00053923 - NGODINI TO ESTCOURT		
	FROM NGODINI TO MAKEKENI TO MADIPHINI, TURN RIGHT TO JOIN D1252, BUTHELEZI GARAGE, PICK UP PASSENGERS AND LOADING PASSENGERS, TURN RIGHT JOIN P10, OFFLOADING PASSENGERS, NO LOADING PASSENGERS AT BATA SHOE COMPANY, LINDOKUHLE STORE, JAFTER STORE, ROSEDALE, DRYCOTT, TENSION, MORLEGH, JOIN BROOMCLIFF ROAD TO ALEXANDRA STREET TOWARDS TAXI RANK, OFFLOADING, LOADING PASSENGERS AND RETURN.		
	FROM ESTCOURT TAXI RANK, TURN LEFT TO ALEXANDRA STREET, JOIN BROOMCLIFF ROAD, TURN RIGHT JOIN P10, NO PICKING PASSENGERS AT MOERIGH, TENSION, DRYCOTT, ROSEDALE, JAPHTAR STORE, BATA SHOE COMPANY, TURN LEFT JOIN D1252, PICK UP PASSENGERS AND OFFLOADING PASSENGERS AT KWABUTHELEZI STORE, MADIPHINI TO NGODINI. (TO PROVIDE A RANK PERMIT)		
12.19	2202EN2202EN00053924 - NYEZANE TO ESTCOURT		
	FROM NYEZANE TAKE D1252 TO MADIPHINI, TURN RIGHT TO JOIN D1252, BUTHELEZI GARAGE, LOADING PASSENGERS, TURN RIGHT JOIN P10, OFFLOADING PASSENGERS, NO LOADING PASSENGERS AT BATA SHOE COMPANY, LINDOKUHLE STORE, JAFTER, STORE, ROSEDALE, DRYCOTT, TENSION, MORLEGH, JOIN BROOMCLIFF ROAD TO ALEXANDRA STREET TOWARDS TAXI RANK OFFLOADING, LOADING PASSENGERS AND RETURN ALONG THE SAME ROUTE.		
12.20	2202EN2202EN00053925 - MQEDANDABA TO ESTCOURT		
	FROM MQEDANDABA TAKE MOTEL ROAD, LOADING PASSENGERS THERE, JOIN P10, PASS DLANGALALA STORE, MDUNTSHINI, MJWAYELI, BHENGU STORE, SAVEMORE, CLINIC, BATA SHOE COMPANY, KWAMDAKANE, LOSKOP POLICE STATION, LINDOKUHLE STORE, JAFTER STORE, ROSEDALE, DRYCOTT, TENSION, MORLEGH JOIN BROOMCLIFF ROAD TO ALEXANDRA STREET TOWARDS TAXI RANK, OFFLOADING, LOADING AND RETURN ALONG THE SAME ROUTE.		
	RETURN.		
	FROM ESTCOURT TAXI RANK, TURN LEFT TO ALEXANDRA STREET, JOIN BROOMCLIFFE ROAD, TURN RIGHT P10, NO PICKING PASSENGERS AT MOERIGH, TENSION, DRYCOTT, PICK UP PASSENGERS AT ROSEDALE, JAPHTAR STORE, TURN RIGHT TO MQEDANDABA.		
12.21	2202EN2202EN00053926 - TATANE TO ESTCOURT		
	FROM TATANE TAKE ROAD P10 TO ESTCOURT LOADING PASSENGERS AT AMANGWE TAXI RANK, PASS BATA SHOE COMPANY, ALONG THE WAY, PASS LINDOKUHLE STORE, JAFTER STORE, ROSEDALE, NO LOADING PASSENGERS AT DRYCOTT, TENSION, MORLEGH, JOIN BROOMCLIFF ROAD TO ALEXANDRA STREET TOWARDS TAXI RANK, OFFLOADING, LOADING PASSENGERS.		
	RETURN.		
	FROM ESTCOURT TAXI RANK, TURN LEFT TO ALEXANDRA STREET, JOIN BROOMCLIFFE ROAD, TURN RIGHT JOIN P10, NO PICKING UP PASSENGERS AT MOERIGHT, TENSION, DRYCOTT, PICK UP PASSENGERS AT ROSEDALE, JAPTHAR STORE, BATA SHOE COMPANY, STRAIGHT TO AMANGWE TRIBAL COURT TAXI RANK.		
12.22	2001A12202EN10053927 - LOSKOP TO ESTCOURT		
	FROM DLANGALALA STORE LOSKOP MDUTSHINI JOIN D214 MJWAYELI PRIMARY SCHOOL BHENGU STORE. SAVE MOR STORE, CLINIC JOIN P10 LOADING, BATA SHOE CO. KWAMDAKANE, LOSKOP POLICE STATION, LINDOKUHLE DRYCOTT STORE OFF – LOADING TENISIN MOONILIEGH TURN LEFT JOIN BROOMCLIFF ROAD, TONGAAT, MASONITE TURN RIGHT JOIN ALEXANDRA STREET TURN RIGHT COME TO ESTCOURT.		
	FROM ESTCOURT TAXI RANK TURN LEFT TO PHILIP STREET AND TURN RIGHT TO LOSKOP ROAD P10 TO AMANGWE TAXI RANK AND RETURN.		
12.23	2202EN2202EN00053930 - MYANGWENI TO ESTCOURT		
	FROM AMANGWE TAXI RANK VIA D1252 MYANGWENI, SLIMANGAMEHLO, EMADOLOBHENI, MFOLOMA, NYAMAMBI, MANDABENI, NGODINI OFF LOADING AT LOSKOP AT THE P10 NO LOADING GO TO ESTCOURT TAXI RANK VIA BROOMCLIFF ROAD TO ALEXANDRA STREET INTO TAXI RANK.		

3)



#### **GAZETTE**

LGKZNG08-2021-JUN **REGION: ALL** 

1) Application Number: APP0129873

Applicant: S NENE ID NO. 7402065303084 Association: SOUTH & NORTH BEACH ADDINGTON TAXI

Existing Licence Holder: EN KHUMALO ID NO. 5905245183087 5)

Type of application: NORMAL TRANSFER 7)

Vehicle Type: MINIBUS

Region: DURBAN CENTRAL 11)

Gazette Number: LGKZNG08-2021-JUN 2)

Applicant Address: 4) 31 STEPPING STONE KITEFISH ROAD RICHARDS BAY 3900

Existing Licence Holder Address: P O BOX 10526 6)

MARINE PARADE DURBAN KWA-ZULU NATAL 4056

Operating Licence Number: LGKZN1303000906 8)

1 X 21 (SEATED) + 0 (STANDING) 10)

21004R239JGS00142027 - ADDINGTON HOSPITAL (RANK 112) TO BEREA ROAD.
FROM RANK (112A) ON ERSKINE TERRACE ADDINGTON HOSPITAL, LEFT INTO RUTHERFORD STREET PICK AND DROP, RIGHT INTO GILLESPIE
STREET PICK UP DROP, LEFT INTO BOSCOMBE PLACE AND ONTO MONTY NAICKER, PICK UP AND DROP ALONG THE WAY. RIGHT INTO STALWART
SIMELANE PICK UP AND DROP OFF, ONTO DAVID WEBSTER, INTO STEVE BIKO ROAD, PICK UP AND DROP OFF. LEFT INTO BOTANIC GARDENS ROAD
PICK UP AND DROP OFF, LEFT INTO KING DINIZULU ROAD PICK UP AND DROP OFF OPPOSITE BEREA CENTRE ON KING DINIZULU ROAD, RETURN
THE FROM BEREA ROAD TO RANK 112 A ADDINGTON HOSPITAL FROM BEREA ROAD (KING DINIZULU ROAD) OPPOSITE BEREA CENTRE, ONTO
PIXLEY KASEME STREET, RIGHT INTO MAHATMA GHANDI ROAD, LEFT INTO BELL STREET, LEFT INTO PRINCE STREET RIGHT INTO SOUTH BEACH
AVENUE, LEFT INTO ERSKINE TERRACE INTO RANK 112A AT ADDINGTON HOSPITAL. PICKING UP AND DROPPING OFF ALONG THE WAY. 12.1

12.2 2206LS2206LS00142039 - BLUE LAGOON 112C TO BEREA ROAD THROUGH ST ANDREWS.

FROM RANK 112C ON SNELL PARADE, INTO SUNCOAST CASINO THE DESIGNATED STOP, PICK UP AND DROP OFF, LEFT INTO SNELL PARADE, RIGHT INTO ARGYLE, LEFT INTO PLAYFAIR ROAD, RIGHT INTO SANDOWN ROAD, PICK UP AND DROP OFF, LEFT INTO SOL HARRIS CRESCENT, LEFT INTO SOMTSEU ROAD, RIGHT INTO PLAYFAIR LEFT INTO KE MASINGA ROAD, RIGHT INTO BOSCOMBE, LEFT INTO GILLESPIE STREET, RIGHT INTO PLAYFAIR, RIGHT INTO DR. PRIXLEY KASEME ROAD, LEFT INTO MANDI, RIGHT INTO ANTON LEMBEDE, LEFT INTO BROAD STREET, RIGHT INTO SANDREW?S STREET, STOP AT THE DESIGNATED STOP AREA, THEN LEFT INTO JOSEPH NDULI, LEFT INTO ANTO LEMBEDE STREET, ONTO RANK 112B. PICKING UP AND DROPPING OFF ALONG THE WAY ON DESIGNATED AREAS.

RETURN: FROM RANK 112B IN BEREA ROAD (KING DINIZULU ROAD), PICK UP AND DROP OFF, RIGHT INTO PARK STREET PICK UP AND DROP OFF, RIGHT INTO PARK STREET PICK UP AND DROP OFF, RIGHT INTO ALEXANDER STREET, LEFT INTO ST ANDREWS STREET, STOP AT THE DESIGNATED STOP FOR PICK UP?S AND DROP OFF?S, LEFT INTO JOSEPH NDULI STREET, RIGHT INTO DR PIXLEY KASEME DROP OFF AND PICK UP ALONG THE WAY, LEFT INTO GILLESPIE STREET, RIGHT INTO BOSCOMBE PLACE, LEFT INTO K.E MASINGA ROAD, RIGHT INTO PLAYFAIR ROAD, LEFT INTO SOMTSEU ROAD, RIGHT INTO SOL HARRIS CRESCENT, RIGHT INTO SANDOWN ROAD, LEFT INTO PLAYFAIR ROAD, RIGHT INTO ARGYLE ROAD, LEFT INTO SNELL PARADE, RIGHT INTO DESIGNATED STOP AT SUNCOAST CASINO, THEN RIGHT INTO SNELL PARADE, LEFT INTO RANK 112C. PICKING UP AND DROPPING OFF ALONG THE WAY.

ALTERNATIVE ROUTE
FROM 112C BLUE LAGOON THROUGH PINE STREET TO BEREA ROAD (KING DINIZULU)FROM RANK 112C ON SNELL PARADE, INTO SUN COAST
CASINO THE DESIGNATED STOP, PICK UP AND DROP OFF, LEFT INTO SNELL PARADE, RIGHT INTO ARGYLE, LEFT INTO PLAYFAIR ROAD, RIGHT INTO
SANDOWN ROAD, PICK UP AND DROP OFF, LEFT INTO SOL HARRIS CRESCENT, LEFT INTO SOMTSEU ROAD, RIGHT INTO PLAYFAIR, LEFT INTO K.E
MASINGA ROAD, RIGHT INTO BOSCOMBE, ONTO MONTY NAICKER STREET, RIGHT INTO JOSEPH NDULI STREET, LEFT INTO DAVID WEBSTER STREET,
RIGHT INTO JULIUS NYERERE AVENUE, ONTO CENTENARY ROAD, LEFT INTO STEVE BIKO ROAD, LEFT INTO BOTANIC GARDENS ROAD, LEFT INTO
KING DINIZULU, DROPPING OFF ALONG THE WAY.

RETURN: FROM KING DINIZULU ROAD, OPPOSITE BEREA CENTRE ONTO DR. PIXLEY KASEME, LEFT INTO GILLESPIE STREET, RIGHT INTO BOSCOMBE PLACE, PICKING UP AND DROPPING OFF ALONG THE WAY. LEFT INTO K.E MASINGA ROAD, RIGHT INTO PLAYFAIR ROAD, LEFT INTO SOMTSEU, RIGHT

12.3 2206LS2206LS00142041 - RANK 112B BEREA ROAD TO 112A ADDINGTON HOSPITAL.

FROM RANK 112B IN BEREA ROAD ( KING DINIZULU). PICK UP AND DROP OFF, RIGHT INTO PARK STREET PICK UP AND DROP OFF, RIGHT INTO ALEXANDER STREET, LEFT INTO ST ANDREWS STREET, STOP AT THE DESIGNATED STOP FOR PICK UPS AND DROP OFFS, LEFT INTO JOSEPH NDULI STREET, RIGHT INTO DR. PIXLEY KASEME DROP OFF AND PICK UP ALONG THE WAY, RIGHT INTO MAHATMA GHANDI ROAD, THEN LEFT BELL STREET LEFT INTO PRINCE STREET, RIGHT INTO SOUTH BEACH AVENUE, LEFT INTO ERSKINE TERRACE, ONTO RANK 112A ADDINGTON HOSPITAL. PICK UP AND DROP OFF ALONG THE WAY

. RETURN: FROM RANK 112A ON ERSKINE TERRACE ADDINGTON HOSPITAL, LEFT INTO RUTHERFORD STREET PICK AND DROP, RIGHT INTO GILLESPIE STREET PICK AND DROP, LEFT INTO DR. PIXLEY KASEME, LEFT INTO MAHATMA GHANDI, RIGHT INTO ANTON LEMBEDE, RIGHT INTO JULIUS NYERERE AVENUE, PICK UP AND DROP OFF, LEFT INTO M.L SULTAN, LEFT INTO STEVE BIKO, LEFT INTO BOTANIC GARDENS ROAD PICK UP AND DROP OFF, LEFT INTO KING DINIZULU ROAD PICK UP AND DROP OFF OPPOSITE BEREA CENTRE ON BEREA ROAD (KING DINIZULU ROAD).

LEFT INTO PAINS DINIZULU NOAD PICK UP AND DHOP OFF OPPUSITE BEHEA CENTHE ON BEREA ROAD (KING DINIZULU ROAD).

2206LS2206LS00142044 - RANK 112B BEREA ROAD TO RANK 112 BLUE LAGOON
FROM RANK 112B IN BEREA ROAD (KING DINIZULU ROAD), PICK UP AND DROP OFF, RIGHT INTO PARK STREET PICK UP AND DROP OFF, RIGHT INTO
ALEXANDER STREET, LEFT INTO ST ANDREWS STOP AT THE DESIGNATED STOP FOR PICK UPS AND DROP OFFS, LEFT INTO JOSEPH NDULI STREET,
RIGHT INTO DR PIXLEY KASEME DROP OFF AND PICK UP ALONG THE WAY, LEFT INTO GILLESPIE STREET, RIGHT INTO BOSCOMBE PLACE, LEFT INTO
K.E. MASINGA ROAD, RIGHT INTO PLAYFAIR ROAD, LEFT INTO SOMTSEU ROAD, RIGHT INTO SOL HARRIS CRESCENT, RIGHT INTO SANDOWN ROAD,
LEFT INTO PLAYFAIR ROAD, RIGHT INTO ARGYLE ROAD, LEFT INTO SNELL PARADE, RIGHT INTO DESIGNATED STOP AT SUNCOAST CASINO, THEN
RIGHT INTO SNELL PARADE, LEFT INTO RANK 112C. 12.4

HE LUHN
FROM RANK 112C ON SNELL PARADE, INTO SUNCOAST CASINO THE DESIGNATED STOP, PICK UP AND DROP OFF, LEFT INTO SNELL PARADE, RIGHT
INTO ARGYLE, LEFT INTO PLAYFAIR ROAD, RIGHT INTO SANDOWN ROAD, PICK UP AND DROP OFF, LEFT INTO SOL HARRIS CRESCENT LEFT INTO
SOMTSEU ROAD, RIGHT INTO PLAYFAIR, LEFT INTO K.E MASINGA ROAD, RIGHT INTO BOSCOMBE, LEFT INTO GILLESPIE STREET, RIGHT INTO
PLAYFAIR RIGHT INTO DR. PIXLEY KASEME ROAD, LEFT INTO MAHATMA GHANDI, RIGHT INTO ANTON LEMBEDE, LEFT INTO BROAD STREET, RIGHT
INTO ST ANDREWS STREET, STOP AT DESIGNATED STOP AREA, THEN LEFT INTO JOSEPH NDULI, LEFT INTO ANTON LEMBEDE STREET, RIGHT INTO
JULIUS NYERERE AVENUE, RIGHT INTO DR. PIXLEY KASEME STREET, ONTO RANK 112B.



LGKZNG08-2021-JUN REGION: ALL

1)	Application Number: APP0129878	2)	Gazette Number: LGKZNG08-2021-JUN
3)	Applicant: AR LALOO ID NO. 5307135024085 Association: PHOENIX TAXI ASSOCIATION	4)	Applicant Address: 45 NEWTON PARK SHASTRI PARK PHOENIX 4068
5)	Existing Licence Holder: NOT APPLICABLE ID NO. NOT APPLICABLE	6)	Existing Licence Holder Address: NOT APPLICABLE
7)	Type of application: NEW OPERATING LICENCE	8)	Operating Licence Number: 1269478
9)	Vehicle Type: MINIBUS TAXI	10)	1 X 9-16 (SEATED) + 0 (STANDING)
11)	Region: GREATER NORTH		
12.1	KZPRERC2759398 - PHOENIX INNER CIRCLE ROUTE UNIT 1 – UNIT 13 FROM PHOENIX TAXI RANK NO.86 INTO PANDORA ROAD, PICK UP PASSE PHOENIX HIGHWAY, PICK UP PASSENGERS, RIGHT TO LONG BURY, PICK PASSENGERS, LEFT TO FERNHAM DRIE, PICK UP PASSENGERS INTO INI UP PASSENGERS, RIGHT TO ABERDARE DRIVE PICK UP PASSENGERS R RIGHT TO WHITE HOUSE AND RETURN TO PHOENIX ON THE SAME ROUT	( UP PASSI DUSTRIAL I IIGHT TO P	ENGERS, CROSS PHOENIX HIGHWAY TO LENHAM DRIVE PICK UP PARK DRIVE PICK UP PASSENGERS LEFT TO HUNSLET DRIVE PICK
12.2	KZPRERC2759447 - INNER CIRCLE UNIT 1, 2, 3, 4, 7 AND 8 FROM PHOEMIX TAXI RANK NO.86, LEFT TO LONGCROFT PICK UP PASSENGERS, RIGHT TO PHOENIX HIGHWAY PICK UP PASSENGERS, RIGHT TO RIDGECRORT DRIVE PICK UP PASSENGERS, RIGHT TO LONGBURRY DRIVE PICK UP PASSENGERS, LEFT TO CROFTBURY DRIVE PICK UP PASSENGERS, LEFT TO EASTBURY DRIVE PICK UP PASSENGERS, RIGHT TO WHITE HOUSE SHOPPING CENTRE. FROM WHITE HOUSE SHOPPING CENTRE INTO R103 LEFT INTO PHOENIX HIGHWAY, LEFT TO GREENBURY DRIVE, LEFT TO DALEVIEW DRIVE, LEFT TO STONEBRIDGE DRIVE, LEFT TO RISEGATE DRIVE, LEFT TO STONEBRIDGE DRIVE AGAIN, RIGHT TO GREENBURY DRIVE, LEFT TO TOWER ROAD, LEFT TO CARDINAL ROAD, RIGHT TO STONEBRIDGE DRIVE, LEFT TO ACARA STREET, LEFT TO STONEBRIDGE DRIVE, LEFT TO PHOENIX HIGHWAY, RIGHT TO PANDORA INTO PHOENIX PLAZA TAXI RANK NO.86.		
12.3			
12.4	KZPRERC2759545 - INNER CIRCLE UNTI 13, 14, 15 AND 16 FROM PHOENIX PLAZA TAXI RANK NO.86, RIGHT TO PANDORA STREET PICK UP PASSENGERS, RIGHT TO PHATHEON STREET PICK UP PASSENGERS, RIGHT TO J G CHAMPION DRIVE PICK UP PASSENGERS, RIGHT TO BRAISFORD AVENUE PICK UP PASSENGERS INTO TATFORD AVENUE PICK UP PASSENGERS, LEFT TO RUEFORD AVENUE PICK UP PASSENGERS, LEFT TO SUNFORD AVENUE PIC UP PASSENGERS, RIGHT TO LENHAM DRIVE PICK UP PASSENGERS, LEFT TO NORTHCROFT AVENUE PICK UP PASSENGERS LEFT TO AVELEN CRESCENT PICK UP PASSENGERS RIGHT TO NEDLEN ROAD PICK UP PASSENGERS, RIGHT TO ESLEEN CRESCENT PICK UP PASSENGERS LEFT TO NORTHCROFT DRIVE PICK UP PASSENGERS, LEFT TO ESLEEN CRESCENT PICK UP PASSENGERS RIGHT TO RUFFLEEN ROAD PICK UP PASSENGERS RIGHT TO LENHAM DRIVE PICK UP PASSENGERS, LEFT TO WESTHAM DRIVE, PICK UP PASSENGERS RIGHT TO HEXHAM ROAD, PICK UP PASSENGERS, LEFT TO IVERHAM ROAD, PICK UP PASSENGERS RIGHT TO CHIPPENHAM ROAD PICK UP PASSENGERS RIGHT TO WESTHAM ROAD PICK UP PASSENGERS AND TURN BACK AT KWAMAMBA STORES ON WESTHAM ROAD, PICK UP PASSENGERS LEFT TO HEXHAM ROAD, PICK UP PASSENGERS LEFT TO BROOKSFERN ROAD, PICK UP PASSENGERS RIGH TO TOTTENHAM PLACE, PICK UP PASSENGERS LEFT TO HEXHAM, LEFT TO TWICKENHAM PLACE PICK UP PASSENGERS LEFT TO HEXAM, LEFT TO WESTHAM ROAD PICK UP PASSENGERS LEFT TO LENHAM PICK UP PASSENGERS RIGHT TO JG CHAMPION DRIVE PICK UP PASSENGERS LEFT TO PHOENIX HIGHWAY RIGHT TO PHATHEON INTO PHOENIX PLAZA TAXI RANK NO.86.		
12.5	KZPRERC2759594 - PALM VIEW ROUTE INNER CIRCLE UNIT 20, 21, 23 ANI FROM PHOENIX PLAZA TAXI RANK NO.86 LEFT TO PERGUSUS ROAD PIC LEFT TO HANNAFORD DRIVE PICK UP PASSENGERS, RIGHT TO CANEHAP PASSENGERS, LEFT TO PALMVIEW DRIVE PICK UP PASSENGERS, RIGHT DRIVE PICK UP PASSENGERS LEFT TO PALMVIEW DRIVE PICK UP PASSENGERS LEFT TO HANNAFORD DRIVE PASSENGERS, LEFT TO HANNAFORD DRIVE PASSENGERS, LEFT TO HANNAFORD DRIVE PASSENGERS, LEFT TO HANDORA ROAD TO PHOENIX PASSENGERS, LEFT TO LONGCROFT, RIGHT TO PANDORA ROAD TO PHOENIX PASSENGERS, LEFT TO LONGCROFT, RIGHT TO PANDORA ROAD TO PHOENIX PASSENGERS, LEFT TO LONGCROFT, RIGHT TO PANDORA ROAD TO PHOENIX PASSENGERS, LEFT TO LONGCROFT, RIGHT TO PANDORA ROAD TO PHOENIX PASSENGERS, LEFT TO LONGCROFT, RIGHT TO PANDORA ROAD TO PHOENIX PASSENGERS, LEFT TO LONGCROFT, RIGHT TO PANDORA ROAD TO PHOENIX PASSENGERS, LEFT TO LONGCROFT, RIGHT TO PANDORA ROAD TO PHOENIX PASSENGERS, LEFT TO LONGCROFT, RIGHT TO PANDORA ROAD TO PHOENIX PASSENGERS, LEFT TO LONGCROFT, RIGHT TO PANDORA ROAD TO PHOENIX PASSENGERS, LEFT TO LONGCROFT, RIGHT TO PANDORA ROAD TO PHOENIX PASSENGERS, LEFT TO LONGCROFT, RIGHT TO PANDORA ROAD TO PHOENIX PASSENGERS, LEFT TO LONGCROFT, RIGHT TO PANDORA ROAD TO PHOENIX PASSENGERS, LEFT TO LONGCROFT, RIGHT TO PANDORA ROAD TO PHOENIX PASSENGERS, LEFT TO LONGCROFT, RIGHT TO PANDORA ROAD TO PHOENIX PASSENGERS, LEFT TO LONGCROFT, RIGHT TO PANDORA ROAD TO PHOENIX PASSENGERS, LEFT TO HANDORA ROAD TO PHOENIX PASSENGERS, LEFT TO LONGCROFT, RIGHT TO PANDORA ROAD TO PHOENIX PASSENGERS, LEFT TO PA	K UP PASS VEN DRIVE TO TRENA ENGERS RI E PICK UP F	: PICK UP PASSENGERS, RIGHT TO JG CHAMPION DRIVE PICK UP ANCE PARK DRIVE PICK UP PASSENGERS, LEFT TO CENTRAL PARK GHT TO JG CHAMPION DRIVE PICK UP PASSENGERS, LEFT TO PASSENGERS RIGHT TO PHOENIX HIGHWAY PICK UP
12.6	KZPRERC2759643 - TERRANCE MANOR ROUTE UNTI 15, 19, 20, 23 AND 24 FROM PHOENIX PLAZA RANK NO.86 PICK UP PASSENGERS, RIGHT TO PANDORA ROAD PICK UP PASSENGERS RIGHT TO PHARTHENON STREET PICK UP PASSENGERS RIGHT TO CHARTFORD DRIVE PICK UP PASSENGERS, LEFT TO SUNFORD DRIVE PICK UP PASSENGERS, RIGHT TO ALLENFORD DRIVE PICK UP PASSENGERS, LEFT TO DIPSIDE ROAD PICK UP PASSENGERS, LEFT TO HANNAFORD DRIVE PICK UP PASSENGERS, LEFT TO CANEHAVEN DRIVE PICK UP PASSENGERS, INTO BROOKDALE DRIVE PICKUP PASSENGERS, LEFT TO CARDHAM DRIVE AND RETURN ON CARDHAM DRIVE TO JOIN CRESTBROOK DRIVE, LEFT TO PALMVIEW DRIVE PICK UP PASSENGERS, LEFT TO TENANCE PARK DRIVE PICK UP PASSENGERS, RIGHT TO PALMVIEW DRIVE PICK UP PASSENGERS, RIGHT TO CRESTBROOK DRIVE PICK UP PASSENGERS, LEFT TO BROOKDALE DRIVE PICK UP PASSENGERS TO CANEHAVEN DRIVE PICK UP PASSENGERS, RIGHT TO CANEHAVEN DRIVE PICK UP PASSENGERS, RIGHT TO HANNAFORD DRIVE PICK UP PASSENGERS, RIGHT TO PHOENIX HIGHWAY, PICK UP PASSENGERS, LEFT TO LONGCROFT, RIGHT TO PANDORA STREET TO PHOENIX TAXI RANK NO.86 IN PHOENIX HIGHWAY, PICK UP PASSENGERS, LEFT TO		
12.7	KZPRERC2759692 - UNIT 17, 18, 19, 20, 21 AND 22 FROM PHOENIX TAXI RANK NO.86 IN PHOENIX PLAZA, PICK UP PASSENG HIGHWAY PICK UP PASSENGERS, LEFT TO STANMORE DRIVE PICK UP P RUDMORE DRIVE PICK UP PASSENGERS, LEFT TO FORESTHAVEN DRIVE PASSENGERS, LEFT TO JG CHAMPION PICK UP PASSENGERS, LEFT TO 0 PICK UP PASSENGERS, LEFT TO CANEHAVEN DRIVE PICK UP PASSENGE HANNAFORD DRIVE PICK UP PASSENGERS, RIGHT TO PHOENIX HIGHWA TO PHOENIX TAXI RANK IN PHOENIX PLAZA.	ASSENGER E PICK UP I CANEHAVE ERS, LEFT	RS, LEFT TO GROVE END DRIVE PICK UP PASSENGERS, LEFT TO PASSENGERS, RIGHT TO VIEWHAVEN DRIVE PICK UP: NO DRIVE PICK UP PASSENGERS, LEFT TO FOREST HAVEN DRIVE TO FOREST HAVEN DRIVE PICK UP PASSENGERS, RIGHT TO



12.8

KZPRERC2759741 - PHOENIX TO VERULAM FROM PHOENIX PLAZA TAXI RANK NO.86 TOPHOENIX HIGHWAY PCIK UP PASSENGER, TO RANK NO.103 PICK UP PASSENGERS, RIGHT TO WHITEHOUSE PICK UP POINT, PICK UP PASSENGERS CONTINUE TO MT EDGECOMBE PICK UP POINT PICK UP PASSENGERS CONTINUE ON R103, LEFT TO M27 (JABU NGCOBO DRIVE) INTO IRELAND STREET VERULAM AND RETURN ON THE SAME ROUTE.

PHOENIX TO VERULAM (ALTERNATIVE ROUTE)
FROM PHOENIX TAXI RANK NO.86 PICK UP PASSENGERS LEFT TO PEGASUS STREET PICK UP PASSENGERS LEFT TO PHOENIX HIGHWAY PCIK UP
PASSENGERS RIGHT TO INDUSTRIAL PARK PICK UP PASSENGERS, RIGHT TO FERNHAM DRIVE PICK UP PASSENGERS, LEFT TO LENHAM DRIVE PICK
UP PASSENGERS, LEFT TO JG CHAMPION DRIVE PICK UP PASSENGERS, LEFT TO R102 (GOPALAL HURBANS) RIGHT TO M27, LEFT RO IRELNAD STREET TAXI RANK IN VERULAM.

RETURN ROUTE
FROM IRELAND STREET TAXI RANK IN VERULAM, INTO M27 (JABU NGCOBO) RIGHT TO OLD MAIN ROAD, RIGHT TO PHOENIX PLAZA TAXI RANK IN
PHOENIX PLAZA.

12.9 KZPRERC2759790 - PHOENIX TO MT EDGECOMBE

REPRENCE/199790 - FRICEINA TO MIT EDGECOMBE FROM PHOENIX TAXI RANK NO.86 IN PHOENIX PLAZA PICK UP PASSENGERS LEFT TO PANDORA STREET PICK UP PASSENGERS LEFT TO PARTHENON PICK UP PASSENGERS RIGHT TO PHOENIX HIGHWAY PICK UP PASSENGERS RIGHT TO R102, LEFT TO SIPHOSETHU ROAD, LEFT TO FLANDERS DRIVE TO FLANDERS MALL IN MT. EDGECOMBE AND RETURN TO PHOENIX PLAZA TAXI RANK NO.86 IN PHOENIX PLAZA ON THE SAME

12.10

KZPRERC2759839 - PHOENIX TO DURBAN FROM PHOENIX TAXI RANK NO.86 IN PHOENIX PLAZA PICK UP PASSENGERS, LEFT TO PANDORA STREET PICK UP PASSENGERS, LEFT TO PARTHENON PICK UP PASSENGERS, RIGHT TOPHOENIX HIGHWAY PICK UP PASSENGERS, RIGHT TO R102, LEFT TO SIPHOSETHU ROAD, LEFT TO FLANDERS DRIVE, INTO M41, RIGHT INTO BRAMFISHER ROAD, LEFT TO SOLDIERS WAY LEFT TO DENNIS HURLEY STREET, LEFT TO INGCUCE STREET, LEFT TO A B XUMA STREET INTO RANK NO.79 IN DURBAN.
RANK 39 IN DURBAN

THINKS IN DURBAN
FROM BRAMFISHER ROAD LEFT TO GREY STREET LEFT TO PRINCE EDWARD STREET TO RANK NO.39 IN DURBAN AND RETURN TO PHOENIX.
RANK 57 IN DURBAN
FROM JULIUS NYERERE AVENUE RIGHT TO MARKET ROAD RIGHT TO JOHANNES NKOSI STREET TO RANK 57 IN DURBAN AND RETURN TO PHOENIX.

**BANK 250 IN DURBAN** 

FROM BRAMFISHER ROAD INTO DAVID WEBSTER STREET RIGHT TO JULIUS NYERERE AVENUE. RIGHT TO MARKET ROAD TAXI RANKNO 250 AND



**REGION: ALL** 

1)	Application Number: APP0129884	2)	Gazette Number: LGKZNG08-2021-JUN
3)	Applicant: PL NTOMBELA ID NO. 6709200623080 Association: UNITED TAXI ASSOCIATION	4)	Applicant Address: P O BOX 595 WARTBURG KWAZULU NATAL 3233
5)	Existing Licence Holder: DS NTOMBELA ID NO. 6404055708083	6)	Existing Licence Holder Address: BOX 595 WATBURG KWAZULU NATAL 3233
7)	Type of application: DECEASED TRANSFER	8)	Operating Licence Number: LGKZN0403000429
9)	Vehicle Type: MINIBUS	10)	1 X 15 (SEATED) + 0 (STANDING)
11)	Region: UMGUNGUNDLOVU		
12.1	2202KR2202L300047462 - 3.CRAMMOND / CLARIDGE INBOUND		
	FROM (ORIGIN):MPOLWENI - MATSHALINI (KP0091)TO (DESTINATION(): QUEEN STREET TAXI TERMINAL (KPX0030)ROUTE:A2477,2476,2475,D708,D73,MR6,BHAMBATHA (GREYTOWN),CHURCH,OLD MARKET,(LANGALIBALELE),(LONGMARKET,MSUKWANA (EAST),CALCUTTA.OUTBOUND:FROM (ORIGIN): QUEEN STREET TAXI TERMINAL (KPX0091)TO(DESTINATION) MPOLWENI - MATHALININ (KPX0091)ROUTE:CHUTNEY,CHURCH,DENDAMBATHA (GREYTOWN),MR6,D73.D708,4275,4276,2477		
12.2	2202KR2100H310047455 - CLAN SYNDICATE - PIETERMARITZBURG		
	INBOUND FROM (ORIGIN): CLAN SYNDICATE (KPX0049)TO (DESTINATION): QUEEN STREET TAXI TERMINAL (KPX0030)ROUTE: UNNAMED ROAD, P56, P9, UNNAMED ROAD, D239, P9, MR6, BHAMBAHTA (GREYTOWN), D73 CHURCH, OLD MARKET, LANGALIBALELE, (LONGMARKET), MSUKWANA (EAST), CALCUTA. OUTBOUND FROM (ORIGIN): QUEEN STREET TAXI TERMINAL (KP0030) TO (DESTINATION): CLAN SYNDICATE - P526 (KPX0049)ROUTE: CHUTNEY, CHURCH, BHAMBATHA (GREYTOWN), D73MR6, P9, D239, UNNAMED ROAD, P9, P526, UNNAMED ROAD.		
12.3	2202KR2202L300047461 - CRAMMOND / CLARIDGE		
	INBOUND: FROM CRAMMOND - P9 /P526 (KP0083)TO (DESTINATION): QUEEN STREET TAXI TERMINAL (KPX0030)ROUTE P9, OTTOS BLUFF, BHAMBATHA, (GREYTOWN) CHURCH, OLD MARKET, LANGALIBALELE, (LONGMARKET) MSUKWANA (EAST), CACUTTA OUTBOUND FROM QUEEN STREET TAXI TERMINAL (KPX0030) TO CRAMMOND - P9 /P526 (KPX0083) ROUTE: CHTNEY, CHURCH, BHAMBATHA (GREYTOWN), P9		



1)	Application Number: APP0129886	2)	Gazette Number: LGKZNG08-2021-JUN	
3)	Applicant: PL NTOMBELA ID NO. 6709200623080 Association: UNITED TAXI ASSOCIATION	4)	Applicant Address: BOX 595 WATBURG KWAZULU NATAL 3233	
5)	Existing Licence Holder: DS NTOMBELA ID NO. 6404055708083	6)	Existing Licence Holder Address: BOX 595 WATBURG KWAZULU NATAL 3233	
7)	Type of application: DECEASED TRANSFER	8)	Operating Licence Number: LGKZN0403002124	
9)	Vehicle Type: MINIBUS	10)	1 X 15 (SEATED) + 0 (STANDING)	
11)	Region: UMGUNGUNDLOVU			
12.1	1 2202KR2202L300047462 - 3.CRAMMOND / CLARIDGE INBOUND FROM (ORIGIN):MPOLWENI - MATSHALINI (KP0091)TO (DESTINATION(): QUEEN STREET TAXI TERMINAL (KPX0030)ROUTE:A247,2476,2476,2476,D708,D73,MR6,BHAMBATHA (GREYTOWN),CHURCH,OLD MARKET,(LANGALIBALELE),(LONGMARKET,MSUKWANA (EAST),CALCUTTA.OUTBOUND:FROM (ORIGIN): QUEEN STREET TAXI TERMINAL (KPX0091)TO(DESTINATION) MPOLWENI - MATHALININ (KPX0091)ROUTE:CHUTNEY,CHURCH,BHAMBATHA (GREYTOWN),MR6,D73,D708,4275,4276,2477			
12.2	2202KR2100H310047455 - CLAN SYNDICATE - PIETERMARITZBURG  INBOUND FROM (ORIGIN): CLAN SYNDICATE (KPX0049)TO (DESTINATION): QUEEN STREET TAXI TERMINAL (KPX0030)ROUTE: UNNAMED ROAD, P56, P9, UNNAMED ROAD, D239, P9, MR6, BHAMBAHTA (GREYTOWN), D73 CHURCH, OLD MARKET, LANGALIBALELE, (LONGMARKET), MSUKWANA (EAST), CALCUTA.  OUTBOUND FROM (ORIGIN): QUEEN STREET TAXI TERMINAL (KP0030) TO (DESTINATION): CLAN SYNDICATE - P526 (KPX0049)ROUTE: CHUTNEY, CHURCH, BHAMBATHA (GREYTOWN), D73MR6, P9, D239, UNNAMED ROAD, P9, P526, UNNAMED ROAD.			
12.3	2202KR2202L300047461 - CRAMMOND / CLARIDGE  INBOUND: FROM CRAMMOND - P9 /P526 (KP0083)TO (DESTINATION): QUEEN STREET TAXI TERMINAL (KPX0030)ROUTE P9, OTTOS BLUFF, BHAMBATHA, (GREYTOWN) CHURCH, OLD MARKET, LANGALIBALELE, (LONGMARKET) MSUKWANA (EAST), CACUTTA OUTBOUND FROM QUEEN STREET TAXI TERMINAL (KPX0030) TO CRAMMOND - P9 /P526 (KPX0083) ROUTE: CHTNEY, CHURCH, BHAMBATHA (GREYTOWN), P9			



LGKZNG08-2021-JUN **REGION: ALL** 

1) Application Number: APP0129890

Applicant: PB SITHOLE 3) ID NO. 6912090369083

Association: NEWLANDS-WEST TAXI ASSOCIATION

Existing Licence Holder: BI SITHOLE 5)

ID NO. 6306185338089

Gazette Number: LGKZNG08-2021-JUN 2)

**Applicant Address:** 4) J770 SIBHUBHU ROAD KWAMASHU 4359

**Existing Licence Holder Address:** 6)

J 770 SIBHUBHU ROAD KWA-MASHU, DURBAN KWA ZULU-NATAL

Type of application: DECEASED TRANSFER AND NEW OPERATING 7) LICENCE

Vehicle Type: MINIBUS 9)

1 X 15 (SEATED) + 0 (STANDING) 10)

Operating Licence Number: LGKZN1403000113

Region: GREATER NORTH 11)

12.1 2206LA21004R00049135 - NEWLANDS WEST TO DURBAN

2206La21004F00049139 - NEWLANDS WEST ITO DURBAN FROM NEWLANDS WEST AREA INTO NEWLANDS WEST AREA INTO NEWLANDS WEST TO DURBAN TO ALL THE ROUTES WITHIN THE NEWLANDS WEST AREA INTO NEWLANDS WEST DRIVE RIGHT INTO INANDA ROAD (M21)AND ALONG ANY OF THE FOLLOWING ROUTES: I. RIGHT INTO THE N2 LEFT INTO UMGENI ROAD, RIGHT INTO ALPINE ROAD INTO BRICKFIELD ROAD LEFT INTO RAMSAY AVENUE, INTO BEREA ROAD NORTH INTO OLD DUTCH ROAD INTO ALICE STREET AND PROCEED TO RANK NO.69 ON ALICE STREET OR ALONG ALICE STREET RIGHT INTO SOLDIERS WAY, RIGHT INTO PINE STREET, RIGHT INTO FIELD STREET AND PROCEED TO THE TAXI STOP ON FIELD STREET.

8)

(RESTRICTED FROM PICKING UP ON FORWARD LEG BETWEEN ALPINE ROAD AND BRICKFIELD ROAD) (RE RESTRICTED FROM SETTING DOWN ON RETURN LEG BETWEEN ALPINE AND BRICKFIELD ROAD).

II. RIGHT INTO THE N2 LEFT INTO UMGENI ROAD (M19) OR ALONG INANDA ROAD, INTO SEA COW ROAD, RIGHT INTO NORTH COAST ROAD, INTO UMGENI ROAD, SOLDIERS WAY, RIGHT INTO PINE STREET, RIGHT INTO FIELD STREET, AND PROCEED TO THE TAXI STOP ON FIELD STREET OR PROCEED ALONG FIELD STREET, LEFT INTO QUEEN STREET, RIGHT INTO RUSSEL STREET, RIGHT INTO ALICE STREET AND PROCEED TO RANK NO.69 ON ALICE STREET.

(RESTRICTED FROM PICKING UP ON FORWARD LEG ALONG UMGENI ROAD, RE RESTRICTED FROM SETTING DOWN ON RETURN LEG ALONG UMGENI

ROAD).
ON THE RETURN TRIP TO NEWLANDS WEST, NO PASSENGERS MAY BE SET DOWN UNTIL REACHING NEWLANDS WEST DRIVE OR BRIARDALE DRIVE.

12.2 2206LA21004R00049136 - DURBAN TO NEWLANDS.

FROM RANK NO.69 ALICE STREET, RIGHT INTO SOLDIERS WAY, RIGHT INTO LEOPOLD STREET, INTO CANONGATE ROAD, INTO THE N3,INTO THE N2,LEFT INTO THE M19 OFF RAMP, LEFT INTO INANDA ROAD, LEFT INTO NEWLANDS WEST DRIVE OR BRIARDALE DRIVE AND CONTINUE ALONG ANY OF THE NEWLANDS WEST ROUTE TO NEWLANDS/WESTRIDGE.

FROM THE TAXI STOP ON FIELD SREET, ALONG FIELD STREET, LEFT INTO LEOPOND STREET, INTO CANONGATE ROAD, INTO THE N3INTO THE N2LEFT INTO THE M19 OFF RAMP LEFT INTO INANDA ROAD, LEFT INTO NEWLANDS WEST DRIVE OR BRIARDALE DRIVE AND CONTINUE ALONG ANY OF THE NEWLANDS WEST ROUTES TO NEWLANDS/WESTRIDGE.

#### ALTERNATIVELY.

FROM THE TAXI STOP ON FIELD STREET, ALONG FIELD STREET LEFT INTO LEOPOLD STREET, INTO CANONGATE ROAD, INTO N3, INTO N2, LEFT INTO THE M19 OFF – RAMP, LEFT INTO INANDA ROAD, LEFT INTO NEWLANDS WEST DRIVE.

BRIARDALE DRIVE AND CONTINUE ALONG ANY OF THE NEWLANDS WEST ROUTES TO NEWLANDS WEST /WESTRIDGE.

#### ALTERNATIVELY

FROM THE TAXI STOP ON FIELD STREET, ALONG FIELD STREET INTO ALBERT STREET, INTO UMGENI ROAD INTO NORTH COAST ROAD [INTO UMGENI ROAD (M19), RIGHT INTO THE N2 OFF - RAMP

INTO NORTH COAST ROAD, RIGHT INTO SEA COW LAKE ROAD, INTO INANDA ROAD AND PROCEED AS IN (1.3).



LGKZNG08-2021-JUN **REGION: ALL** 

1) Application Number: APP0129892

Applicant: PB SITHOLE 3) ID NO. 6912090369083

Association: NEWLANDS-WEST TAXI ASSOCIATION

Existing Licence Holder: BI SITHOLE 5)

ID NO. 6306185338089

Gazette Number: LGKZNG08-2021-JUN 2)

**Applicant Address:** 4) J770 SIBHUBHU ROAD KWAMASHU 4359

**Existing Licence Holder Address:** 6)

J 770 SIBHUBHU ROAD KWA-MASHU, DURBAN KWA ZULU-NATAL KWA-ZULU NATAL 4360

Type of application: DECEASED TRANSFER AND NEW OPERATING 7)

FIELD STREET AND PROCEED TO THE TAXI STOP ON FIELD STREET.

LICENCE

Vehicle Type: MINIBUS TAXI 9)

Region: GREATER NORTH 11)

Operating Licence Number: LKNKZN0147292 8) 1 X 9-16 (SEATED) + 0 (STANDING)

12.1 2206LA21004R00049135 - NEWLANDS WEST TO DURBAN

22/06/22/10/41/00/49/133 - NEWLANDS WEST ID DURBAN FO ALL THE ROUTES WITHIN THE NEWLANDS WEST AREA INTO NEWLANDS WEST DRIVE RIGHT INTO INANDA ROAD (M21)AND ALONG ANY OF THE FOLLOWING ROUTES: I. RIGHT INTO THE N2 LEFT INTO UMGENI ROAD, RIGHT INTO AND ANY OF THE FOLLOWING ROUTES: I. RIGHT INTO THE N2 LEFT INTO UMGENI ROAD, RIGHT INTO AND ANTO THE N2 LEFT INTO WAS ALICE STREET AND PROCEED TO RANK NO 69 ON ALICE STREET OR ALONG ALICE STREET RIGHT INTO SOLDIERS WAY, RIGHT INTO PINE STREET, RIGHT INTO SOLDIERS WAY, RIGHT INTO PINE STREET, RIGHT INTO

(RESTRICTED FROM PICKING UP ON FORWARD LEG BETWEEN ALPINE ROAD AND BRICKFIELD ROAD) (RE RESTRICTED FROM SETTING DOWN ON RETURN LEG BETWEEN ALPINE AND BRICKFIELD ROAD)

10)

II. RIGHT INTO THE N2 LEFT INTO UMGENI ROAD (M19) OR ALONG INANDA ROAD, INTO SEA COW ROAD, RIGHT INTO NORTH COAST ROAD, INTO UMGENI ROAD, SOLDIERS WAY, RIGHT INTO PINE STREET, RIGHT INTO FIELD STREET, AND PROCEED TO THE TAXI STOP ON FIELD STREET OR PROCEED ALONG FIELD STREET, LEFT INTO QUEEN STREET, RIGHT INTO RUSSEL STREET, RIGHT INTO ALICE STREET AND PROCEED TO RANK NO.69 ON ALICE STREET

(RESTRICTED FROM PICKING UP ON FORWARD LEG ALONG UMGENI ROAD, RE RESTRICTED FROM SETTING DOWN ON RETURN LEG ALONG UMGENI

NOAD). ON THE RETURN TRIP TO NEWLANDS WEST, NO PASSENGERS MAY BE SET DOWN UNTIL REACHING NEWLANDS WEST DRIVE OR BRIARDALE DRIVE.

12.2 2206LA21004R00049136 - DURBAN TO NEWLANDS.

FROM RANK NO.69 ALICE STREET, RIGHT INTO SOLDIERS WAY, RIGHT INTO LEOPOLD STREET, INTO CANONGATE ROAD, INTO THE N3,INTO THE N2,LEFT INTO THE M19 OFF RAMP, LEFT INTO INANDA ROAD, LEFT INTO NEWLANDS WEST DRIVE OR BRIARDALE DRIVE AND CONTINUE ALONG ANY OF THE NEWLANDS WEST ROUTE TO NEWLANDS/WESTRIDGE.

FROM THE TAXI STOP ON FIELD SREET, ALONG FIELD STREET, LEFT INTO LEOPOND STREET, INTO CANONGATE ROAD, INTO THE N3INTO THE N2LEFT INTO THE M19 OFF RAMP LEFT INTO INANDA ROAD, LEFT INTO NEWLANDS WEST DRIVE OR BRIARDALE DRIVE AND CONTINUE ALONG ANY OF THE NEWLANDS WEST ROUTES TO NEWLANDS/WESTRIDGE.

ALTERNATIVELY.

FROM THE TAXI STOP ON FIELD STREET, ALONG FIELD STREET LEFT INTO LEOPOLD STREET, INTO CANONGATE ROAD, INTO N3, INTO N2, LEFT INTO THE M19 OFF – RAMP, LEFT INTO INANDA ROAD, LEFT INTO NEWLANDS WEST DRIVE.

BRIARDALE DRIVE AND CONTINUE ALONG ANY OF THE NEWLANDS WEST ROUTES TO NEWLANDS WEST /WESTRIDGE.

ALTERNATIVELY

FROM THE TAXI STOP ON FIELD STREET, ALONG FIELD STREET INTO ALBERT STREET, INTO UMGENI ROAD INTO NORTH COAST ROAD [INTO UMGENI ROAD (M19), RIGHT INTO THE  $N2\ OFF-RAMP$ 

NTO NORTH COAST ROAD, RIGHT INTO SEA COW LAKE ROAD, INTO INANDA ROAD AND PROCEED AS IN (1.3)

12.3

2206LA21004R00049137 - NEWLANDS WEST TO DURBAN METRO
FROM NEWLANDS WEST (CASTLEHILL AREAMILARINA DRIVE, VIA NEWLANDS WEST PARK REHABILITATION CENTRE(KHULULA HOUSING
PROJECT),INTO BRIARDALE DRIVE, ALONG BRIARDALE DRIVE, RIGHT INTO INANDA ROAD, RIGHT INTO THE N2,INTO N3,INTO BEREA ROAD NORTH,
INTO OLD DUTCH ROAD, INTO ALICE STREET AND PROCEED TO RANK NO.69 ON ALICE STREET.

12.4

2206LA21004R00049138 - NEWLANDS WEST TO DURBAN METRO FROM NEWLANDS WEST B5,INTO CASTLEHILL DRIVE, LEFT INTO HILLDALE DRIVE, RIGHT INTO BRIARDALE DRIVE, RIGHT INTO INANDA ROAD, RIGHT INTO THE N2, ALONG INTO THE N3, ALONG THE N3 INTO BEREA NORTH, INTO OLD DUTCH ROAD, INTO ALICE STREET, AND PROCEED TO RANK NO.69 ON ALICE STREET.



LGKZNG08-2021-JUN **REGION: ALL** 

1) Application Number: APP0129896

Applicant: I SHEIK 3) ID NO. 7301175047088

Association: NORTHERN SUBURBS TAXI ASSOCIATION

Existing Licence Holder: NOT APPLICABLE **ID NO. NOT APPLICABLE** 

Type of application: NEW OPERATING LICENCE 7)

Vehicle Type: MINIBUS 9) Region: UMGUNGUNDLOVU 11)

5)

12.1 22067622068T00053103 - NORTHDALE N0.2 – BOMBAY TO FREEDOM SQUARE TERMINAL

INBOUND FROM:GHANDI/ MADURAI-IN MADURAI (KPR0024) TO FREEDOM SQUARE TERMINAL NO2 -OFF CHURCH (KP0001).

FROM: GHANDI, BOMBAY, CHOTA MOTALA (OLD GREYTOWN), BHAMBATHA (GREYTOWN), CHURCH.

OUTBOUND FROM: FREEDOM SQUARE TERMINAL NO 2- OFF CHURCH (KPC0001) TO GHANDI/MADURAI-IN MADURAI (KPR0024).

A CHURCH, GREYTOWN, OLD GREYTOWN, BOMBAY, GHANDI.

RESTRICTIONS

ONLY OFF-LOADING OF PASSENGERS PERMITTED ALONG GREYTOWN ROAD FROM MANCHESTER ROAD TO OLD GREYTOWN ROAD, AND IN OHRTMANN ROAD FROM MANNING AVENUE TO ECHO ROAD. ALONG THIS SECTION OF THE ROUTE, THE LOADING OF PASSENGERS IS NOT PERMITTED.

SECONDARY ROUTES:

SECONDARY ROUTES:
BANGALORE: BOMBAY – JAIPUR
BOMBAY: GHANDI – SHARJAH
BOSHOP: CHURCH -LOOP
BRANDAW: BOMBAY – LOTUS
CASSIMJEE
CHETTY: BOMBAY – NULLAH
EAST: CHURCH -LOOP
EAST: LONGMARKET – CHURCH

FAILSWORTH

GAYSINGH GHANDI : LONGMARKET – SHARJAH

HARDEV

JAIPUR JEWIRIAL : BOMBAY – VEERRAPPA JHANSI JINNAH : SHARJAH –SONO

JINNAH: SHARJAH – SONO
KRISHNAN: NULLIAH – LOTUS
LAHORE: BOMBAY – MURSORE
LONGMARKET: MURPHY – EAST
LOTUS: BOMBAY – HARDEV
MANNING: EAST - ORTHMANN
MYSORE: LAHORE – OLD GREYTOWN
NULLIAH: CHETTY – KRISHNAN
OLD GREYTOWN: BOMBAY – MYSORE
OLD GREYTOWN: MANCHESTER – NEW GREYTOWN
SAROJINI: BOMBAY – GHANDI
SHARJAH: BOMBAY – GHANDI
SONI: JINNAH – SANJIEFVI

SONI : JINNAH – SANJEEVI VEERAPPA.

NOT APPLICABLE

2)

4)

6)

Operating Licence Number: LKNKZN0145523 8)

**Existing Licence Holder Address:** 

Gazette Number: LGKZNG08-2021-JUN

1 X 15 (SEATED) + 0 (STANDING) 10)

**Applicant Address:** 

33 MADURAI ROAD NORTHDALE

PIETERMARITZBURG **KWA-ZULU NATAL** 

2)



**GAZETTE** LGKZNG08-2021-JUN

**REGION: ALL** 

1) Application Number: APP0129897

Applicant: I SHEIK 3) ID NO. 7301175047088

Association: NORTHERN SUBURBS TAXI ASSOCIATION

Existing Licence Holder: NOT APPLICABLE 5)

**ID NO. NOT APPLICABLE** 

Type of application: NEW OPERATING LICENCE 7)

Vehicle Type: MINIBUS 9)

Region: UMGUNGUNDLOVU 11)

Gazette Number: LGKZNG08-2021-JUN

**Applicant Address:** 4) 33 MADURAI ROAD NORTHDALE PIETERMARITZBURG **KWA-ZULU NATAL** 

**Existing Licence Holder Address:** 6)

NOT APPLICABLE

Operating Licence Number: LKNKZN0112906 8)

1 X 15 (SEATED) + 0 (STANDING) 10)

12.1 22068T22068T00053102 - NORTHDALE NO.1 - DUNVERIA TO FREEDOM SQUARE TERMINAL

INBOUND: BOMBAY / REGINA TERMINUS - IN BOMBAY (KPR0004) TO FREEDOM SQUARE TERMINAL NO- CHURCH (KPC0001).

FROM BOMBAY, REGINA, SPRINGVALE, BOMBAY, CHOTA MOTALA (OLD GREYTOWN), BHAMBAHTHA (GREYTOWN), CHURCH.

OUTBOUND: FREEDOM SQUARE TERMINAL NO. OFF CHURCH (KPC0001) TO BOMBAY / REGINA TERMINUS - IN BOMBAY (KPC0001).

FROM OLD MARKET, LANGALIBALELE (LONGMARKET), MURPHY, CHURCH, BOMBAY, SPRINGVALE, REGINA, BOMBAY.

ALTERNATIVE ROUTING.

OUTBOUND: A. CHURCH, GREYTOWN, OLD GREYTOWN, BOMBAY, SPRINGVALE, REGINA, BOMBAY.

RESTRICTIONS.

ONLY OFF-LOADING OF PASSENGERS IS PERMITTED ALONG GREYTOWN ROAD FROM MANCHESTER ROAD TO OLD GREYTOWN ROAD, AND IN ORHRTMANN ROAD FROM MANNING AVENUE TO ECHO ROAD. SECONDARY ROUTES:

ALLANDALE : KHAN – OLD GREYTOWN AMOD : KARACHI – OLD GREYTOWN ARTHUR

ARTHUR BAIJOO: ALLANDALE – NAIDOO BOMBAY: BOMBAY/REGINA TERMINUS – SPRINGVALE BOSHOFF: CHURCH –LOOP BUTTERFLY

DECCAN : DEHLI - OLD GREYTOWN

DECCAN: DEHLI – OLD GREYTOWN
DEHLI
EAST: CHURCH – LOOP
FAILSWORTH
GINGER: OLD GREYTOWN – MANCHESTER
KARACHI
KHAN: ALLANDALE \_ OLD GREYTOWN
KITTY BOYD
LONGMARKET: EAST – MURPHY
LOOP: BOSHOP - EAST
MANCHESTER
MANNING: BOSHOP – OHRTMAN
MATTISON
NAIDOO: KHAN – OLD GREYTOWN
OHRTHMANN: GREYTOWN – MANNING
OTTOS BLUFF: GREYTOWN – ROYSTON
PASTORAL: BOMAY – BOMBAY

OTTOS BLUFF: GHEYTUWN - HOYSTON PASTORAL: BOMAY - BOMBAY ROSEDALE ROYSTON: MANNING ROSEDALE SIRKHOD: KITTY BOYD - OLD GREYTOWN TRICHY: KARACHI -OLD GREYTOWN ROAD VERDIC.



I)	Application Number: APP0129906	2)	Gazette Number: LGKZNG08-2021-JUN
3)	Applicant: □ ZNSP TRANSPORT AND BUSINESS ENTERPRISE (PTY) LTD ID NO. 2015/068106/07 Association: NOT AVAILABLE	4)	Applicant Address: 972 KUNJU DRIVE LONG HOMES 2000 KOKSTAD 4700
5)	Existing Licence Holder: NOT APPLICABLE ID NO. NOT APPLICABLE	6)	Existing Licence Holder Address: NOT APPLICABLE
7)	Type of application: NEW OPERATING LICENCE	8)	Operating Licence Number: NOTAVAILABLE
9)	Vehicle Type: METERED TAXI	10)	1 X 0-8 (SEATED) + 0 (STANDING)
11)	Region: SISONKE		



1)	Application Number: APP0129908	2)	Gazette Number: LGKZNG08-2021-JUN
3)	Applicant: L MTHEMBU ID NO. 9102126397087 Association: NOT AVAILABLE	4)	Applicant Address: 5 HAWK STREET EXT 7 KOKSTAD 4700
5)	Existing Licence Holder: NOT APPLICABLE ID NO. NOT APPLICABLE	6)	Existing Licence Holder Address: NOT APPLICABLE
7)	Type of application: NEW OPERATING LICENCE	8)	Operating Licence Number: NOTAVAILABLE
9)	Vehicle Type: MOTORCAR	10)	1 X 4 (SEATED) + 0 (STANDING)
11)	Region: SISONKE		
12.1	1 KZPRERC2832849 - 45 HOPE STREET OPPOSITE THE SPUR SUPER MARKET TO POINTS WITHIN THE RADUIS OF 50 KILOMETRES AND RETURN.		



OUTBOUND FROM: UNDERBERG ROUTE - PASSING: P126,MR7 TO BULWER.

## GAZETTE LGKZNG08-2021-JUN

**REGION: ALL** 

1)	Application Number: APP0129913	2)	Gazette Number: LGKZNG08-2021-JUN
3)	Applicant: MC NCOBENI ID NO. 6501255327083 Association: BULWER & DONNYBROOK TAXI ASSOCIATION	4)	Applicant Address: P O BOX 493 UNDERBERG KWAZULU-NATAL
5)	Existing Licence Holder: NOT APPLICABLE ID NO. NOT APPLICABLE	6)	3257  Existing Licence Holder Address:  NOT APPLICABLE
7)	Type of application: NEW OPERATING LICENCE	8)	Operating Licence Number: LGKZN0503000677
9)	Vehicle Type: MINIBUS	10)	1 X 15 (SEATED) + 0 (STANDING)
11)	Region: SISONKE		
12.1	1 2206L021004R00051147 - BULWER TO DURBAN		
	INBOUND FROM: BULWER, ROUTE - PASSING: D782,MR23, MR7, MOSES MABHIDA (EDENDALE) ROAD, ARCHIE GUMEDE (NEWPORT) ROAD, GLADYS MANZI (MURRAY) ROAD, CB DOWNES, MARKET, N3, M13, OLD MAIN ROAD, CROMPTON ROAD, M13, N3 TO DURBAN.		
	OUTBOUND:		
	FROM: DURBAN ROUTE - PASSING: N3, MARKET ROAD, CB DOWNES, GLADYS MANZI (MURRAY)ROAD, ARCHIE GUMEDE (NEWPRT), MOSES MABHIDA (EDENDALE) ROAD, MR7, MR23,D782 TO BULWER.		
	RESTRICTIONS:		
	IN PINETOWN, ONLY OFF-LOADING OF PASSENGERS IS PERMITTED. TH	HE LOADING	OF PASSENGERS IN PINETOWN IS NOT PERMITTED.
12.2	2206L022069U10051149 - BULWER TO IXOPO.		
	INBOUND FROM: BULWER ROUTE - PASSING: MR7, MR23 TO IXOPO.		
	OUTBOUND FROM: IXOPO ROUTE - PASSING: MR23,MR7 TO BULWER.		
12.3	2206L02202B910051150 - BULWER TO UNDERBERG		

LGKZNG08-2021-J REGION: ALL

1)	Application Number: APP0129924	2)	Gazette Number: LGKZNG08-2021-JUN
3)	Applicant: NW CELE ID NO. 7912100638088 Association: THUTHUKANI TAXI ASSOCIATION (HARDING)	4)	Applicant Address: PO BOX 80 HARDING 4680
5)	Existing Licence Holder: RB CELE ID NO. 5704075680084	6)	Existing Licence Holder Address: 8452 OAK CRESENT ORLANDO GARDENS SOWETO KWA-ZULU NATAL 1818
7)	Type of application: DECEASED TRANSFER AND NEW OPERATING LICENCE	8)	Operating Licence Number: LKNKZN0112073
9)	Vehicle Type: MINIBUS TAXI	10)	1 X 9-16 (SEATED) + 0 (STANDING)
11)	Region: UGU-OGWINI		
12.1	22026D21004R10052004 - HARDING TAXI RANK TO DURBAN.		
	APPROVED TAXI RANK IN HARDING , TURN LEFT TO FIELD STREET UPON RI UNTIL APPROACHING LIVINGSTONG / HAWKINS STREET INTERSECTION, TU AND TURN TO THE RIGHT (EAST) PROCEED AND TURN LEFT INTO JOYNER I ROAD, TURN RIGHT TO OLD MAIN ROAD (TE HUIS), TURN RIGHT TO MOBEN (OFFLOAD & LOAD), (SWINTON ROAD), PROCEED TO N2 UNTIL YOU JOIN SN YOU JOIN SMITH STREET, WARWICK AVENUE, OLD DUTCH ROAD, CENTENAFORWARD ROUTE IN REVERSE.	RN RIGH ROAD, T I ROAD ( MITH ST	HT INTO HAWKINS STREET LEADING TO N2. PROCEED ALONG N2 URN LEFT INTO PROSPECTON ROAD, TURN RIGHT TO WILCOX JOIN HIMALAYAS ROAD (PENDLEBURY ROAD), TO RANK 59A REET, WARWICK AVENUE, OLD DUTCH ROAD, CENTENARY UNTIL
12.2	22026D22067A10052006 - HARDING TO PORT SHEPSTONE		
	UPON LEAVING HARDING TAXI RANK, TURN LEFT TO FIELD STREET UPON F UNTIL APPROACHING THE LIVINGSTONE / HAWKINS STREET INTERSECTION ALONG NZ, TURN TO THE RIGHT (EAST) AND PROCEED TO APPROVED TAXI FORWARD ROUTE IN REVERSE.	N, AND T	URN RIGHT INTO HAWKINS STREET LEADING TO N2. PROCEED
12.3	22026D22026D00052007 - HARDING TAXI RANK TO IZINGOLWENI.		
	FROM APPROVED TAXI RANK IN HARDING, TURN LEFT INTO FIELD STREET STREET UNTIL YOU APPROACH THE LIVINGSTONE / HAWKINS STREET INTE PROCEED ALONG NZAND TURN TO THE RIGHT (EAST) PROCEED UNTIL YOU OFFLOAD, LOAD AND RETURN ALONG THE FORWARD ROUTE IN REVERSE.	RSECTI	ON; TURN RIGHT INTO HAWKINS STREET LEADING TO N2.
12.4	22026D22068T10052008 - HARDING TAXI RANK TO PIETERMARITZBURG.		
	FROM HARDING TAXI RANK, TURN LEFT TO FIELD STREET, UPON REACHING APPROACHING THE LIVINGSTONE / HAWKINS STREET INTERSECTION AND LEFT (WEST) PROCEED UNTIL TURNING RIGHT TO R56. PROCEED ALONG R PIETERMARITZBURG EITHER TURN LEFT INTO COLLEGE ROAD OR TURN LE APPROVED TAXI RANK IN PIETERMARITZBURG. OFFLOAD, LOAD AND RETU	TURN R 56 AND FT INTO	GHT INTO HAWKINS STREET LEADING TO N2. AT N2, TURN TO THE PASS UMZIMKULU, IXOPO, RICHMOND, AND AT ) COMMERCIAL ROAD UNTIL JOINING LONGMARKET STREET INTO
	ONLY DROP OFF AT MZIMKHULU, IXOPO AND RICHMOND.		
12.5	22026D22024E10052009 - HARDING TAXI RANK TO KOKSTAD.		
	FROM APPROVED TAXI RANK IN HARDING TURN LEFT INTO FIELD STREET USTREET UNTIL YOU APPROACH THE LIVINGSTONE / HAWKINS STREET INTE PROCEED ALONG NZ AND TURN LEFT (WEST) JOIN R56 AND PROCEED INTO RETURN ALONG THE FORWARD ROUTE IN REVERSE.	RSECTI	ON TURN RIGHT INTO HAWKINS STREET LEADING TO N2.
12.6	22026D22026D00052010 - HARDING TAXI RANK TO EGUGWINI.		
	FROM APPROVED TAXI RANK IN HARDING TURN LEFT TO FIELD STREET UP STREET UNTIL APPROACHING THE LIVINGSTONE / HAWKINS STREET INTER PROCEED ALONG N2 AND TURN TO THE RIGHT, PROCEED UNTIL YOU TURN TAXI RANK IN GUGWINI. OFFLOAD, LOAD AND RETURN ALONG THE FORWAI	SECTION TO THE	N; TURN RIGHT INTO HAWKINS STREET LEADING TO N2. E LEFT TO UMZIMKULU ROAD AND PROCEED INTO APPROVED
12.7	22026D22026D00052011 - HARDING TO KWA-JALI		
	FROM APPROVED TAXI RANK IN HARDING TURN LEFT TO FIELD STREET UP STREET UNTIL APPROACHING THE LIVINGSTONE / HAWKINS STREET INTER PROCEED ALONG NZ AND TURN LEFT (WEST), PROCEED UNTIL TURNING TO IN KWA-JALI (D862). OFFLOAD, LOAD AND RETURN ALONG THE FORWARD F	SECTIO THE L	N; AND TURN RIGHT INTO HAWKINS STREET LEADING TO N2. EFT (WEZA ROAD), PROCEED AGAIN INTO APPROVED TAXI RANK
12.8	22026D22026D00052012 - HARDING TO EKHWEZI FROM APPROVED TAXI RANK IN HARDING TURN LEFT TO FIELD STREET UP STREET UNTIL APPROACHING THE LIVINGSTONE / HAWKINS STREET INTER ALONG N2 AND TURN LEFT (WEST) PROCEEDS INTO APPROVED TAXI RANK FORWARD ROUTE IN REVERSE.	RSECTIO	N; TURN RIGHT INTO HAWKINS STREET LEADING TO N2. PROCEED
12.9	22026D22026D00052013 - HARDING TAXI RANK TO WEZA SAWMILL.		
	FROM APPROVED TAXI RANK IN HARDING TURN LEFT TO FIELD STREET UP STREET UNTIL YOU APPROACH THE LIVINGSTONE / HAWKINS STREET INTE PROCEED ALONG N2 AND TURN LEFT (WEZA ROAD) INTO APPROVED TAXI I ROUTE IN REVERSE.	RSECTI	ON; TURN RIGHT INTO HAWKINS STREET LEADING TO N2.
12.10	22026D22026D00052014 - HARDING TAXI RANK TO KWA MBOTHO.		
	FROM APPROVED TAXI RANK IN HARDING TURN LEFT TO FIELD STREET UP STREET UNTIL APPROACHING THE LIVINGSTONE / HAWKINS STREET INTER ALONG N2 AND TURN RIGHT (EAST), PROCEED INTO APPROVED TAXI RANK ROUTE IN REVERSE.	SECTIO	N, TURN RIGHT INTO HAWKINS STREET LEADING TO N2. PROCEED



12.11	22026D22026D00052015 - HARDING TO SANTOMBE				
	FROM APPROVED TAXI RANK IN HARDING TURN LEFT TO FIELD STREET UPON REACHING THE INTERSECTION, TURN LEFT INTO LIVINGSTONE STREET UNTIL APPROACHING LIVINGSTONE / HAWKINS STREET INTERSECTION, TURN RIGHT INTO HAWKINS STREET LEADING TO N2. PROCEED ALONG N2 AND TURN RIGHT (EAST), PROCEED INTO APPROVED TAXI RANK IN SANTOMBE. OFFLOAD, LOAD AND RETURN ALONG THE FORWARD ROUTE IN REVERSE.				
12.12	22026D22026D00052016 - HARDING TAXI RANK TO NYUSWA.				
	FROM APPROVED TAXI RANK IN HARDING TURN LEFT TO FIELD STREET UPON REACHING THE INTERSECTION, YOU TURN LEFT INTO LIVINGSTONE STREET UNTIL YOU APPROACH THE LIVINGSTONE / HAWKINS STREET INTERSECTION; TURN RIGHT INTO HAWKINS STREET LEADING TO N2. PROCEED ALONG N2 AND TURN RIGHT (EAST), PROCEED INTO APPROVED TAXI RANK IN NYUSWA. OFFLOAD, LOAD AND RETURN ALONG THE FORWARD ROUTE IN REVERSE.				
12.13	22026D22026D00052017 - HARDING TO RIETVLEI				
	FROM APPROVED TAXI RANK IN HARDING TURN LEFT TO FIELD STREET UPON REACHING THE INTERSECTION, TURN LEFT INTO LIVINGSTONE STREET UNTIL APPROACHING THE LIVINGSTONE/HAWKINS STREET INTERSECTION; TURN RIGHT INTO HAWKINS STREET LEADING TO N2. PROCEED ALONG N2 AND TURN LEFT (WEZA) PROCEED UNTIL YOU JOIN R56 (MANUBER) AND TURN RIGHT AND PROCEED INTO APPROVED TAXI RANK IN RIETVLEI. OFFLOAD, LOAD AND RETURN ALONG THE FORWARD ROUTE IN REVERSE.				
12.14	22026D22026D00052018 - HARDING TO NGUNJINI				
	FROM APPROVED TAXI RANK IN HARDING TURN LEFT TO FIELD STREET UPON REACHING THE INTERSECTION, YOU TURN LEFT INTO LIVINGSTONE STREET UNTIL YOU APPROACH THE LIVINGSTONE / HAWKINS STREET INTERSECTION; TURN RIGHT INTO HAWKINS STREET LEADING TO N2. PROCEED ALONG N2 AND TURN LEFT AND PROCEED UNTIL YOU TURN TO THE RIGHT AT SINGISI ROAD AND PROCEED INTO APPROVED TAXI RANK IN NGUNGINI. OFFLOAD, LOAD AND RETURN ALONG THE FORWARD ROUTE IN REVERSE.				
12.15	22026D22026D00052019 - HARDING TO KWA-GQIGQA				
	FROM APPROVED TAXI RANK IN HARDING TURN LEFT TO FIELD STREET UPON REACHING THE INTERSECTION, LEFT INTO LIVINGSTONE STREET UNTIL APPROACHING THE LIVINGSTONE / HAWKINS STREET INTERSECTION, TURN RIGHT INTO HAWKINS STREET LEADING TO N2. AT HAWKINS STREET TURN LEFT AND PROCEED ALONG BIZANA ROAD UNTIL YOU TURN TO THE LEFT TO KWA-GQIGQA ROAD P327 AND PROCEED INTO APPROVED TAXI RANK. OFFLOAD, LOAD AND RETURN ALONG THE FORWARD ROUTE IN REVERSE.				
12.16	22026D22026D00052020 - HARDING TO KWAMACHI				
	FROM APPROVED TAXI RANK IN HARDING TURN TO FIELD STREET UPON REACHING THE LIVINGSTONE / FIELD STREET INTERSECTION, YOU TURN LEFT INTO LIVINGSTONE STREET UNTIL YOU APPROACH THE LIVINGSTONE / HAWKINS STREET YOU TURN TO THE LEFT AND PROCEED WITH BIZANA ROAD UNTIL YOU TURN TO THE LEFT TO KWAMACHI ROAD P58 AND PROCEED INTO APPROVED TAXI RANK. OFFLOAD, LOAD AND RETURN ALONG THE FORWARD ROUTE IN REVERSE.				

LGKZNG08-2021-JUN REGION: ALL

1)	Application Number: APP0129932	2)	Gazette Number: LGKZNG08-2021-JUN
3)	Applicant: GRISSELDA PHUMLILE XABA ID NO. 5810040149087 Association: UMZIMKHULU TAXI OWNERS ASSOCIATION	4)	Applicant Address: STRANGERS' REST KROMHOEK UMZIMKHULU 3297
5)	Existing Licence Holder: ME XABA ID NO. 4804285687084	6)	Existing Licence Holder Address: STRANGERS REST FARM UMZIMKHULU
7)	Type of application: DECEASED TRANSFER	٥١	3297 Operating Licence Number: LGKZN0503000299
7) 9)	Vehicle Type: MINIBUS	8) 10)	1 X 15 (SEATED) + 0 (STANDING)
11)	Region: SISONKE	10)	TX 10 (OE/TEB) 10 (OT/TEBING)
12.1	3100LL2100D510047050 - UMZIMKULU TO MATATIELE FROM UMZIMKULU TAXI RANK TURN RIGHT JOIN R56 PASS CLYDESDALE PF TURN RIGHT JOIN R56 PASS WIMPY,PROCEED JOIN HOPE STREET PROCEE JOIN MARKET STREET TO MATATIELE TAXI RANK AND RETURN ON THE SAM	D AND T	URN LEFT JOIN R56 PASS CEDAVILLE PROCEED AND TURN RIGHT
12.2	320AIL3100LL00047052 - UMZIMKULU(RIVERSIDE) TO DESTINATION: UMZIMK PROCEED AND PASS MALENE SAW MILL PROCEED AND CROSS NGWANGW PROCEED AND CROSS UMZIMKULU BRIDGE PROCEED PASS MONDI, CREIGH LOCATION PROCEED AND PASS NCOMANI HIGH SCHOOL PROCEED AND TURETURN ON THE SAME ROUTE.	ANE BRI	DGE PROCEED AND PASS SANYONGWANA HIGH SCHOOL IOCEED TURN RIGHT JOIN T52 PROCEED AND PASS MAHEHLE
12.3	320AIL22068T10047058 - FROM:UMZIMKULU RIVERSIDE TO DESTINATION:PIE ROAD PROCEED AND PASS CREIGHTON PROCEED AND JOIN R612 PROCEE ALEXANDER ROAD PROCEED AND TURN LEFT JOIN CHIEF ALBERT LUTHUL BOSCHOFF STREET TURN LEFT TO PIETERMARIZBURG TAXI RANK AND RET	D AND JO STREET	OIN R56 PROCEED AND PASS RICHMOND PROCEED AND JOIN TURN RIGHT JOIN LANGALIBALELE STREET TURN LEFT JOIN
12.4	320AIL21007710047059 - DEPART FROM RIVERSIDE TO DESTINATION HARDII NYANISWENI LOCATION CROSS RAILWAY LINE PROCEED AND PASS SIDIKIE PASS NTSIKENI PROCEED MALENGE BRIDGE PROCEED AND PASS BAWINIL AND PASS ZAMA STORE AND CROSS MARHEWINI BRIDGE PROCEED AND P. LOCATION, DONTSU MLENZANA PROCEED TURN LEFT TO SINGISI FOREST I NCAMBELE KWAMADLATHU FARM, REDSDALE LOCATION, KWAFILE LOCATIC TURN LEFT JOIN R56 PROCEED AND PASS MULANTSIMBI FOREST AND THEI RIGHT JOIN N2 PROCEED AND PASS FOREST PLANTATION AND PASS GUY SIGHT JOIN MURCHISON PROCEED AND CROSS STOP STREET, CROSS MUSHARDING TAXI RANK AND RETURN ON THE SAME ROUTE.  NB:THERE ARE PICK UPS AND DROP OFFS ALONG THE WAY.	DENI LOC E STORE ASS NON PRODUC ON LANG N PASS E SAWMILL	ATION, PROCÉED AND PASS EGITON LOCATION, PROCEED AND E PROCEED AND PASS BHISHOBHI TRIBAL AUTHORITY PROCEED MARHANJANA LOCATION PROCEED AND PASS MAKANGALA IT PASS MPHURHU PLANTATION, NGUNJINI, NJUNGA, SEKELAN SEWAGHT PLANTATION PROCEED TO NGQUMARHENI JUCTION ENGELE FOREST AND PASS MAGALELA SERVICE STATION TURN PROCEED AND TURN PROCEED AND TURN
12.5	320AIL2206LS10047060 - FROM UMZIMKULU RIVERSIDE TO DESTINATION: D CREIGHTON AND JOIN R612 TURN RIGHT PROCEED PASS R612 TURN RIGHT PROCEED AND JOIN N3 AND PASS (OFF AND PROCEED TURN TO UMLAZI ROAD PROCEED AND JOIN N3 AND PASS (OFF AND PROCEED TURN RIGHT TO CROMPTON ROAD, TURN LEFT TO M13 LEFT JOIN WEST STREET TURN LEFT TO DURBAN THEATRE LANE AND RETINB.THERE ARE DROP - OFFS ALONG THE WAY.	PROCE COMPER PROCEE	IED PASS IXOPO TURN LEFT JOIN R56 PROCEED PASS RICHMOND IDOWN PROCEED AND TURN LEFT TO RICHMOND ROAD DROP- ID TO JOIN N3 PROCEED TURN RIGHT TO BEREA ROAD AND TURN
12.6	3100LL2206LS10047062 - UMZIMKHULU TO DURBAN UMZIMKHULU TAXI RANK TURN LEFT JOIN R56 PROCEED PASS IXOPO PASS N3 PASS CAMPERDOWN PASS MARIAN HILL TOLL PLAZA PROCEED AND TUI ROAD PROCEED JOIN M31 OLD MAIN ROAD (DROP OFF) AND PROCEED AND TURN RIGHT TO BEREA ROAD JOIN WEST STREET AND TURN LEFT TO BRO	RN LEFT TURN F	TO M1 RICHMOND ROAD OFF RAMP TURN LEFT TO RICHMOND RIGHT TO CROMPTON ROAD TURN LEFT TO M13 PROCEED AND
	PINETOWN ALTERNATIVE ROUTE: FROM UMZIMKULU TAXI RANK TURN RIGH JOIN N3 TAKE M13 OFF RAMP PROCEED ON M13 TURN LEFT TO M31 OLD M/ LEFT TO M13 JOIN N3 PROCEED TURN RIGHT TO BEREA ROAD JOIN WEST S THEATRE LANE TAXI RANK.	AIN ROAL	O (DROP OFF PROCEED AND TURN RIGHT TO CROMPTON TURN
	RETURN ROUTE:FROM THEATRE LANE TAXI RANK JOIN WEST STREET TURI MARIAN HILL,PASS CAMPER DOWN TURN LEFT TO UMLAAS ROAD TURN LEF UMZIMKHULU TAXI RANK.		
12.7	3100LL31000500047954 - FROM UMZIMKHULU TAXI RANK TURN LEFT JOIN R HOPEWELL BRANCH AND TURN LEFT JOIN MARGARET STREET PASS IXOPC TAXI RANK AND RETURN ONTHE ROUTE. N.B:THERE ARE PICK-UPS AND DROP-OFFS ALONG THE WAY.		
12.8	3100LL21007710047955 - FROM UMZIMKULU TO DESTINATION :HARDING FROCLYDESDALE PROCEED AND PASS IBISI TOWNSHIP PROCEED AND PASS RIGHT TO RIETVLEI TAXI RANK AND HOSPITAL THERE ARE DROP-OFF AND ITURN LEFT AT MAGALELA JOIN N2 DROP -OFF AND PICK-UPS PROCEED AN STREET PROCEED AND TURN LEFT JOIN FIELD STREET TO HARDING TAXI F	IETVLEI PICK-UPS D TURN I	SECONDARY SENIOR SECONDARY SCHOOL PROCEED AND TURN S RETURN BACK AND TURN RIGHT JOIN R56 PROCEED ABND RIGHT JOIN MARCHISON STREET AND CROSS MASGRAVE
12.9	3100LL3100LL00047956 - UMZIMKULU - RIETVLEI		
	FROM UMZIMKHULU TAXI RANK TURN RIGHT JOIN R56 PROCEED AND PASS PICK-UPS PASS STRAL HOEK BRANCH (DROP-OFF & PICK-UPS) PROCEED T KWAZULU AND SLOVAS (DROP-OFFS & PICK-UPS) PROCESS TO DUZE & S.D. MATUGULU BRIDGE, TO MLOZANA (DROP-OFFS & PICK-UPS) PROCEED AND & PICK-UPS) PROCEED & CROSS ELUCINGWENI BRIDGE TO KOKSHILL STO! PICKUPS) PROCEED TO KWANKOSI STOP (DROP-OFFS & PICK-UPS) PROCE! & PICK-UPS) PROCESS AND PASS KWANOBILA SCHOOL & RIETVLE! J.S. PIERHAWUKA BRANCH TURN RIGHT TAXI RANK AND RETURN ON THE SAME F	O ELUTH AMOYI T CROSS II P (DROP SS & PAS ROCEED	HUMENI THERE ARE (DROP-OFFS & PICK UPS) PROCESS TO HERE ARE (DROP-OFFS & PICK-UPS) PROCEED AND CROSS BISI LOCATION TO ESIMPINTSHWENI & ESIHLAHLENI (DROP-OFFS -OFF & PICKUPS) PROCEED TO KWANKOSI STOP (DROP-OFF & S GRAVE YARD TO PHOLAPAKI & MAHOBE BRANCH (DROP-OFFS
12.10	3100LL21009Z10047953 - UMZIMKULU TO KOKSTAD.		
	FROM UMZIMKULU TAXI RANK TURN RIGHT JOIN R576 PROCEED AND PASS RIETVLEI LOCATION PROCEED AND PASS, NGQUMARHENI JUNCTION PROC STREET PROCEED TURN RIGHT JOIN DOWER STREET TO KOKSTAD TAXI RA	EED AND	D TURN RIGHT JOIN R56, PASS WIMPY PROCEED AND JOIN HOPE



**REGION: ALL** 

| 12.11 | 2202D422024E10136609 - UMZIMKHULU RIVERSIDE TO KOKSTAD.

FROM UMZIMKHULU(RIVERSIDE) TAXI RANK PROCEED AND PASS NYANISWENI LOCATION CROSS RAILWAY LINE PROCEED SIDIKEDENI LOCATION PROCEED AND PASS EGITON LOCATION PROCEED AND PASS MALENGE BRIDGE PROCEED AND NTSIKENI POLICE STATION PROCEED AND PASS BAWINILE STORE AND PASS BHISHOBI PROCEED AND PASS ZAMA STORE AND CROSS MARHEWENI BRIDGE PROCEED AND PASS MANORALA LOCATION, JONITSU MILEZAND PROCEED AND PASS DRSSIN LOCATION AND PASS MABHOKISI FARM PROCEED AND PASS MARHELANE GARAGE PROCEED AND PASS DISKOKO FARM PROCEED AND PASS ETRICK PROCEED AND PASS KWAKHATHI FARM PROCEED AND PASS KARK POST PROCEED AND PASS TSHAYAMOYA ROAD PROCEED AND PASS MT CARRY SCHOOL AND PASS SHELL GARAGE PROCEED AND PASS POLICE STATION TURN LEFT TO KOKSTAD TAXI RANK AND RETURN ON THE SAME ROUTE.THERE ARE PICK-UPS AND DROP-OFF ALONG THE WAY.

3)

9)



## **GAZETTE**

LGKZNG08-2021-JUN **REGION: ALL** 

Application Number: APP0129934 1)

Applicant: ☐ MALINGA FAMILY TRUST ID NO. IT001058/2013

Association: CLERMONT AND KWADABEKA TAXI OWNERS ASS.

5)

Existing Licence Holder: SG MARIME ID NO. 7105075674085

Type of application: NORMAL TRANSFER 7)

11) Region: DURBAN WEST

Vehicle Type: MINIBUS

Gazette Number: LGKZNG08-2021-JUN 2)

Applicant Address: 4) 3 ZIMBAMBELENI WAY KWA-DABEKA NEW-GERMANY 3610

Existing Licence Holder Address: PO BOX 21130

NEW GERMANY, PINETOWN KWA ZULU NATAL

Operating Licence Number: LGKZN1503001889 8)

1 X 9 (SEATED) + 0 (STANDING) 10)

12.1 2206PC2206RK00048113 - KWADABEKA KK HOSTEL TO PINETOWN

> FROM KK RANK TURN LEFT INTO NORTH ROAD TURN RIGHT INTO 12TH STREET JOIN DINKELMAN ROAD TURN RIGHT INTO SHEPSTONE ROAD TURN RIGHT INTO CROMPTON STREET TURN RIGHT INTO UNION LANE TURN LEFT INTO GLENUGIE ROAD JOIN MOODIE STREET TURN LEFT INTO HILL STREET TURN EFT INTO HILL STREET TURN ELFT INTO HILL STREET TURN GENUGIE ROAD TURN RIGHT INTO LAUTH STREET TURN LEFT INTO CROMPTON STREET TURN LEFT INTO SHEPSTONE ROAD TURN RIGHT INTO DUNKELMAN ROAD TURN RIGHT INTO 1ST AVENUE TURN LEFT INTO NORTH ROAD TURN RIGHT INTO AND INTO KK TAXI RANK.

12.2 2206PC2206R400048114 - KWADABEKA KK TO WESTMEAD

FROM KK TAXI RANK TURN LEFT INTO NORTH ROAD, TURN RIGHT INTO 12TH STREET, JOIN DINKELMAN ROAD TURN RIGHT INTO SHEPSTONE ROAD TURN LEFT INTO CROMPTON STREET TURN RIGHT INTO LAUTH STREET TURN LEFT INTO GLENUGIE ROAD TURN RIGHT INTO OLD MAIN ROAD, RICHMOND ROAD TURN RIGHT INTO TRAFFORD STREET JOIN GOODWOOD ROAD TURN LEFT INTO MAHOGANY ROAD TO A DESIGNATED TAXI STOP AND RETURN ALONG THE SAME ROUTE TO KK TAXI RANK. (11) KK TO WESTMEAD / METROFILE FROM KK TAXI RANK TURN LEFT INTO NORTH ROAD TURN RIGHT INTO SHEPSTONE ROAD TURN RIGHT INTO CROMPTON STREET TURN RIGHT INTO LAUGHT STREET TURN LEFT INTO MORD TURN RIGHT INTO SHEPSTONE ROAD TURN RIGHT INTO TRAFFORD STREET JOIN HILLCLIMB ROAD TO MONZA ROAD TO A DESIGNATED TAXI STOP AND RETURN ALONG THE SAME ROUTE TO KK TAXI RANK. (111) KK TO WESTMEAD / BAKERYFROM KK TAXI RANK TURN LEFT INTO NORTH ROAD, TURN RIGHT INTO SAD VENUE JOIN DINKELMAN ROAD TURN RIGHT INTO SHEPSTONE ROAD TURN RIGHT INTO CROMPTON STREET TURN RIGHT INTO LAUGHT ROAD, TURN LEFT INTO GLENUGIE ROAD, TURN RIGHT INTO OLD MAIN ROAD RICHMOND ROAD TURN RIGHT INTO OLD MAIN ROAD RICHMOND ROAD TURN RIGHT INTO ALEXANDE ROAD, TURN LEFT INTO MALCOM ROAD TURN RIGHT INTO CIRCUIT ROAD TURN RIGHT INTO ALEXANDE ROAD, TURN LEFT INTO MALCOM ROAD TURN RIGHT INTO CIRCUIT ROAD TURN RIGHT INTO ALEXANDE ROAD, TURN LEFT INTO MALCOM ROAD TURN RIGHT INTO ALEXANDE ROAD, TURN LEFT INTO MALCOM ROAD TURN RIGHT INTO ALEXANDE ROAD, TURN LEFT INTO MALCOM ROAD TURN RIGHT INTO SADE ROUTE TO KK TAXI RIGHT INTO CLARK ROAD TURN LEFT INTO ALEXANDER ROAD TO A DESIGNATED TAXI STOP AND RETURN ALONG THE SAME ROUTE TO KK TAXI

12.3 2206PB2206RK00048116 - CLERMONT TO PINETOWN

FROM CLERMONT TAXI RANK TURN RIGHT INTO CLERMONT ROAD JOIN POSSELT ROAD JOIN SHEPSTONE ROAD, TURN RIGHT INTO CROMPTON STREET, TURN RIGHT INTO UNION LANE, TURN LEFT INTO GLENUGIE ROAD JOIN MOODIE, TURN RIGHT INTO HILL STREET INTO HILL STREET TAXI RANK AND RETURN WITH HILL STREET TURN LEFT INTO MOODIE STREET JOIN GLENUGIE ROAD TURN RIGHT INTO LAUGHT STREET, TURN LEFT INTO CROMPTON STREET, TURN LEFT INTO SHEPSTONE ROAD JOIN POLSSELT ROAD CLERMONT ROAD JOIN CLERMONT ROAD TURN RIGHT INTO NORTH TO CLERMONT TAXI RANK.

12.4 2206PB2206R400048117 - CLERMONT TO WESTMEAD

FROM CLERMONT TAXI RANK TURN RIGHT INTO CLERMONT ROAD JOIN POSSELT ROAD SHEPSTONE ROAD, TURN RIGHT INTO CROMPTON STREET TURN RIGHT INTO LAUGHT STREET TURN LEFT INTO GLENUGIE ROAD, TURN LEFT INTO OLD MAIN ROAD, JOIN RICHMOND ROAD, TURN RIGHT INTO TRAFFORD ROAD JOIN GOODWOOD ROAD, TURN LEFT INTO MAHOGANY ROAD A TO A DESIGNATED TAXI STOP AND RETURN ALONG THE SAME ROUTE TO CLERMONT TAXI RANK. (II)CLERMONT TO WESTMEAD! METROFILE AND RETURN FROM CLERMONT TAXI RANK TURN RIGHT INTO CLERMONT ROAD JOIN POSSELT ROAD JOIN SHEPSTONE ROAD TURN RIGHT INTO CROMPTON STREET TURN RIGHT INTO LAUGHT STREET TURN LEFT INTO GLENUGIE ROAD TURN RIGHT INTO OLD MAIN ROAD JOIN RICHMOND ROAD TURN RIGHT INTO TRAFFORD ROAD JOIN HILLCLIMB ROAD TO MONZA ROAD TO A DESIGNATED TAXI STOP AND RETURN TO CLERMONT TAXI RANK ALONG THE SAME ROUTE. (III) CLERMONT TO WESTMEAD!/BAKERY AND RETURN FROM CLERMONT TAXI RANK TURN RIGHT INTO CLERMONT ROAD JOIN POSSELT ROAD JOIN SHEPSTONE ROAD TURN RIGHT INTO CROMPTON STREET TURN RIGHT INTO LAUGHT STREET TURN LEFT INTO GLENUGIE ROAD TURN RIGHT INTO OLD MAIN ROAD JOIN RICHMOND ROAD TURN RIGHT INTO OLD MAIN ROAD JOIN RICHMOND ROAD TURN RIGHT INTO CIRCUIT ROAD TURN RIGHT INTO CLERMONT TOWN RIGHT INTO CLERMONT ROAD TURN RIGHT INTO CIRCUIT ROAD TURN RIGHT INTO CLERMONT ROAD TURN RIGHT INTO CIRCUIT ROAD TURN RIGHT INTO CLERMONT ROAD TURN RIGHT INTO CIRCUIT ROAD TURN RIGHT INTO CLERMONT ROAD TURN RIGHT INTO CLERMONT ROAD TURN RIGHT INTO CLERMONT TAXI RANK ALONG THE SAME ROUTE TO CLERMONT RAXI RANK CLARK ROAD TURN LEFT INTO ALEXANDER ROAD TO A DESIGNATED TAXI STOP AND RETURN ALONG THE SAME ROUTE TO CLERMONT TAXI RANK.

12.5 21004R2206RK00048118 - CLERMONT TO DURBAN

FROM CLERMONT TAXI RANK TURN RIGHT INTO CLERMONT ROAD, JOIN POSSELT ROAD, TURN LEFT INTO OTTO VOLEK ROAD JOIN STAPLETON ROAD, TURN RIGHT INTO M13 JOIN N3, WESTERN FREE WAY, TURN RIGHT INTO GREY STREET, TURN LEFT INTO WEST STREET, TURN LEFT INTO ALIWAL STREET, TURN LEFT INTO PINE STREET, TURN RIGHT INTO RUSSELL STREET, TURN LEFT INTO LEOPOLD STREET, JOIN MARKET STREET UNIVERSITY AVENUE TURN RIGHT INTO RANK NO.231 WARWICK AVENUE AND RETURN WITH WARWICK AVENUE, TURN LEFT INTO CANNONGATE ROAD ONTO N3 OFF RAMP AND USE SAME ROUTE TO CLERMONT TAXI RANK.

12.6 2206PC2206RK00048107 - KWADABEKA TO PINETOWN

FROM KWADABEKA A TAXI RANK, PASSING KK HOSTEL TURN LEFT INTO NORTH ROAD, TURN LEFT INTO 3RD AVENUE, JOINING DINKELMAN ROAD, TURN RIGHT INTO SHEPSTONE ROAD, TURN RIGHT INTO CROMPTON STREET, TURN RIGHT INTO UNION LANE, TURN LEFT INTO GLENUGIE ROAD JOINING MOODIE STREET, TURN LEFT INTO HILL STREET, INTO HILL STREET TAXI RANK AND RETURN WITH HILL STREET, TURN LEFT INTO MOODIE STREET JOIN STREET JOIN GLENUGIE ROAD TURN RIGHT INTO LAUTH STREET, TURN LEFT INTO CROMPTON STREET, TURN LEFT INTO SHEPSTONE ROAD TURN RIGHT INTO DINKELMAN ROAD TURN LEFT INTO NORTH ROAD, AND PROCEED TO KWA-DABEKA "A" TAXI RANK

12.7

FROM KWADABEKA A TAXI RANK, PASSING KK HOSTEL TURN LEFT INTO NORTH ROAD, TURN RIGHT INTO 3RD AVENUE JOIN DINKELMAN ROAD, JOINING OTTO VOLEK ROAD, JOIN STAPLETON ROAD, JOIN M13, JOIN N3 TURN RIGHT INTO WESTERN FREEWAY, TURN RIGHT INTO GREY STREET TURN LEFT INTO WEST STREET, TURN LEFT INTO PINE STREET, TURN RIGHT INTO RUSSEL STREET, TURN LEFT INTO LEFOPOLD STREET, TO CITY MARKET, UNIVERSITY AVENUE TURN RIGHT INTO RANK NO. 231 WARWICK AVENUE AND RETURN WITH WARWICK AVENUE TURN LEFT INTO CANNONGATE ROAD ALONG N3 OFF RAMP AND USING THE SAME ROUTE IN THE OPPOSITE DIRECTION AND PROCEED TO KWA-DABEKA "A" TAXI RANK



LGKZNG08-2021-JUN **REGION: ALL** 

#### 12.8 2206PC2206RK00048110 - KWADABEKA TO PINETOWN

FROM KWA-DABEKA D TAXI RANK. PASSING KWA-DABEKA CLINIC TURN RIGHT INTO NORTH ROAD, TURN RIGHT INTO 3RD AVENUE JOIN DINKELMAN ROAD, TURN RIGHT INTO SHEPSTONE ROAD, TURN RIGHT CROMPTON STREET, TURN RIGHT INTO UNION LANE, TURN LEFT INTO GLENUGIE ROAD JOIN MOODIE STREET, TURN RIGHT INTO HILL STREET, INTO HILL TAXI RANK AND RETURN WITH HILL STREET, TURN LEFT INTO MOODIE STREET JOIN GLENUGIE ROAD, TURN RIGHT INTO LAUTH STREET, TURN LEFT INTO CROMPTON STREET, TURN LEFT INTO SHEPTONE ROAD, TURN RIGHT INTO DINKELMAN ROAD, TURN LEFT INTO 1ST AVENUE LEFT INTO NORTH ROAD AND PROCEED TO KWA-DABEKA "D" TAXI RANK.

#### 12.9 2206PC21004R00048111 - KWADABEKA D TO DURBAN

FROM KWA-DABEKA D TAXI RANK, PASSING KWA-DABEKA CLINIC TURN RIGHT INTO NORTH ROAD TURN RIGHT INTO 3RD AVENUE JOIN DINKELMAN ROAD, JOIN OTTO VOLEK ROAD JOIN STAPLETON ROAD, TURN LEFT TO M13 JOIN WESTERN FREE WAY, TURN RIGHT INTO GREY STREET TURN LEFT INTO LEFT INTO WEST STREET TURN LEFT INTO ALIWAL STREET TURN LEFT INTO LEFT INTO STREET TURN RIGHT INTO CRUSSEL STREET TURN LEFT INTO LEOPOLD STREET TURN RIGHT INTO CITY MARKET UNIVERSITY AVENUE TURN RIGHT INTO RANK NO.231 WARWICK AVENUE AND RETURN WITH WARWICK AVENUE TURN RIGHT INTO CANNONGATE ROAD ALONG N3 OFF RAMP AND USING THE SAME ROUTE IN THE OPPOSITE DIRECTION AND PROCEED TO KWA-DABEKA "D" TAXI RANK

#### 12.10 2206PC21004R00048112 - KWADABEKA KK HOSTEL TO DURBAN

FROM KK TAXI RANK TURN LEFT INTO NORTH ROAD TURN RIGHT INTO 12TH STREET JOIN DINKELMAN ROAD OTTO VOLEK ROAD JOIN STAPLETON ROAD TURN RIGHT INTO M13 JOIN N3 TURN RIGHT INTO WESTERN FREEWAY, TURN RIGHT INTO GREY STREET TURN LEFT INTO WEST STREET TURN LEFT INTO ALIWAY STREET TURN LEFT INTO PINE STREET, TURN RIGHT INTO RUSSEL STREET, TURN LEFT INTO LEOPOLD STREET, TO CITY MARKET, UNIVERSITY AVENUE TURN RIGHT INTO RANK NO.231/ WARWICK AVENUE AND RETURN AND RETURN WITH WARWICK AVENUE TURNING LEFT INTO CANNONGATE ROAD ALONG N3 OFF RAMP AND USING THE SAME ROUTE PROCEEDING TO KK HOSTEL TAXI RANK.

#### 12.11 2206PB21004R00048115 - CLERMONT TO DURBAN

FROM CLERMONT TAXI RANK TURN RIGHT INTO CLERMONT ROAD TURN LEFT INTO OTTO VOLEK ROAD JOIN STAPLETON ROAD, TURN RIGHT INTO M13 JOIN N3, WESTERN FREE WAY TURN RIGHT INTO GREY STREET TURN LEFT INTO WEST STREET TURN LEFT INTO ALIWAL STREET TURN LEFT INTO PROBLES TREET, TURN RIGHT INTO PROBLES TREET, TURN RIGHT INTO RANK NO. 231 WARWICK AVENUE AND RETURN WITH WARWICK AVENUE TURN LEFT INTO CANNONGATE ROAD INTO N3 OFF RAMP AND USE SAME ROUTE TO CLERMONT TAXI RANK.

- 21004R2206P900048121 CONDITIONS
  GENERAL CONDITIONS APPLICABLE TO ALL ROUTES:
  1).PASSENGERS MAY BE PICKED UP AND/OR SET DOWN ONLY AT DESIGNATED TAXI RANKS OR TAXI STOPS, WHICH SHALL EXCLUDE BUS STOPS.
  2) ON THE INBOUND TRIP TO DURBAN, NO PASSENGERS MAY BE PICKED UPEN ROUTE FROM ENTERING THE N3, UNTIL REACHING UNIVERSITY AVENUE TAXI RANK NO.231
  3) ON THE TRIP TO MOLWENI WYEBANK, NO PASSENGERS MAY BE SET DOWN UNTIL REACHING H13.

- 4) ENTRY OR RANKING ON PRIVATE PROPERTY IS NOT PERMITTED WITHOUT THE WRITTEN PERMISSION OF THE LANDLORD, A COPY OF WHICH MUST BE SUPPLIED TO THE BOARD.

  5) WITHOUT HAVING ENTERED INTO AN AGREEMENT WITH OTHER OPERATORS ON A COMMON ROUTE, AS CONTEMPLATED BY SECTION 88(2) OF ACT 2000, THE PICKING UP OR SETTING OF PASSENGERS ON SUCH AGREEMENT MUST BE SUPPLIED TO THE BOARD.

- ACT 2000, THE PICKING UP OR SETTING OF PASSENGERS ON SUCH AGREEMENT MUST BE SUPPLIED TO THE BOARD.

  8) AT RANKS, WHETHER ON-STREET OR OFF-STREET, ONLY THE TAXIS THAT CAN BE ACCOMADATED IN THE DEMARCATED AREA MAY OCCUPY THE
  RANK. EXCESS VEHICLES MUST HOLD ELSEWHERE.

  7) RANK PERMITS OR LETTERS OF AUTHORITY MUST BE PRODUCED IN RESPECT OF ALL RANKS IN MUNICIPAL AREAS, IN PARTICULAR MAJOR
  TOWNS AND CITIES AND IN PARTICULAR INTER-PROVINCIAL DESTINATIONS.

  8) THE ALLOCATION OF ANY ROUTE OR PORTION OF ROUTE IS SUBJECT TO THE CONDITION THAT IT HAS BEEN APPROVED AND ALLOCATED IN
  GOOD FAITH AND THAT SUCH ROUTE WILL BE INVALID SHOULD IT TRANSPIRE THAT THE ROUTE OR PORTION THERE OF WILL, OR HAS CAUSED
  CONFLICT DUE TO IT HAVING BEEN APPROVED BASED ON INCORRECT OR FALSE INFORMATION SUPPLIED TO THE BOARD OR AS RESULT OF AN
  EDROD BY IN SUCH INSTANCE THE ORDSTAINS LICENCE MILET BE DESTIDANCE. ERROR.IN SUCH INSTANCE THE OPERATING LICENCE MUST BE RETURNED TO THE BOARD FOR CORRECTION. 9) THE VEHICLE MUST BE COVERED BY MOTOR VEHICLE INSURANCE AS WELL AS PERSONAL LIABILITY INSURANCE

#### 12.13 2206PC2206LS00050241 - KWADABEKA D TO DURBAN

FROM KWADABEKA D TAXI RANK, PASSING KWADABEKA CLINIC TURN RIGHT INTO NORTH ROAD, TURN RIGHT INTO 3RD AVENUE, JOIN DINKLEMAN ROAD, JOIN OTTO VOLEK ROAD, JOIN STAPLETON ROAD, TURN LEFT TO M13, JOIN N3, WESTERN FREE WAY, TURN RIGHT INTO GREY STREET, TURN LEFT INTO WEST STREET, TURN LEFT INTO ALIWAL STREET, TURN LEFT INTO PINE STREET, TURN RIGHT INTO RUSSEL STREET, TURN LEFT INTO LEOPOLD STREET, TURN RIGHT INTO CITY MARKET, UNIVERSITY AVENUE, TURN RIGHT INTO RANK NO. 231 WARWICK AVENUE AND RETURN WITH WARWICK AVENUÉ, TURN LEFT INTO CANNONGATÉ ROAD ALONG N3 OFF RAMP AND USING THE SAME ROUTE IN THE OPPOSITE DIRECTION AND ROCEED TO KWADABEKA D TAXI RANK

#### 12.14 2206PC2206LS00050243 - KK HOSTEL TO DURBAN

FROM KK TAXI RANK TURN LEFT INTO NORTH ROAD, TURN RIGHT INTO 12TH STREET JOIN DINKELMAN ROAD JOIN OTTO VOLEK ROAD, JOIN STAPLETON ROAD, TURN RIGHT INTO M13 JOIN N3, TURN RIGHT INTO WESTERN FREEWAY, TURN RIGHT INTO GREY STREET, TURN LEFT INTO HIST INTO WESTERT, TURN LEFT INTO ALLWAL STREET, TURN RIGHT INTO RUSSEL STREET, TURN LEFT INTO LEOPOLD STREET, TO CITY MARKET, UNIVERSITY AVENUE, TURN RIGHT INTO RANK NO. 231/ WARWICK AVENUE AND RETURN WITH WARWICK AVENUE TURNING LEFT INTO CANNONGATE ROAD ALONG N3 OFF RAMP AND USING THE SAME ROUTE PROCEEDING TO KK HOSTEL TAXI RANK.

#### 12.15 2206PC2206RK00050246 - KK HOSTEL TO PINETOWN

FROM KK RANK TURN LEFT INTO NORTH ROAD, TURN RIGHT INTO 12TH STREET, JOIN DINKELMAN ROAD, TURN RIGHT INTO SHEPSTONE ROAD, TURN RIGHT INTO CROMPTON STREET, TURN RIGHT INTO UNION LANE, TURN LEFT INTO GLENUGIE ROAD, JOIN MOODIE STREET, TURN LEFT INTO HILL STREET INTO MOODIE STREET, TURN LEFT INTO MOODIE STREET, JOIN GLENUGIE ROAD, TURN RIGHT INTO LAUTH STREET, TURN LEFT INTO MOODIE STREET, JOIN GLENUGIE ROAD, TURN RIGHT INTO LAUTH STREET, TURN LEFT INTO SHEPSTONE ROAD, TURN RIGHT INTO DINKELMAN ROAD, TURN RIGHT NTO 1ST AVENUE, TURN LEFT INTO NORTH ROAD, TURN RIGHT INTO AND INTO KK TAXI RANK.

#### 2206LS2206BK00050252 - DUBBAN TO PINETOWN 12.16

FROM RANK NO. 231 TAKING CANNONGATE ROAD OFF-RAMP, JOIN N3, TO JOIN M13 TO JOIN UNDERWOOD ROAD TURN INTO CAVERSHAME TURN LEFT INTO RAILWAY STREET TURN LEFT INTO HILL STREET AND INTO HILL STREET TAXI RANK AND RETURN ALONG THE SAME ROUTE IN REVERSE

#### 12.17 2206LS2206P900050254 - DURBAN TO WESTVILLE PRISON

FROM UNIVERSITY AVENUE TAXI RANK INTO WARWICK AVENUE, LEFT INTO CANNONGATE ROAD, INTO WESTERN FREEWAY (N3) LEFT INTO OFF-RAMP TO SPINE ROAD ALONG SPINE ROAD, RIGHT INTO SPINE ROAD EXT. LEADING TO THE WESTVILLE PRISON. FROM WESTVILLE PRISON TURN LEFT INTO SPINE ROAD, TURN TO N3, JOIN WESTERN FREE WAY, TURN RIGHT TO MARKET STREET, UNIVERSITY AVENUE TURN RIGHT TO RANK NO.231 WARWICK AVENUE



LGKZNG08-2021-JUN REGION: ALL

#### 12.18 2206PC21004R00048109 - KWADABEKA A TO DURBAN

FROM KWADABEKA A TAXI RANK, PASSING KK HOSTEL TURN LEFT INTO NORTH ROAD, TURN RIGHT INTO 3RD AVENUE JOIN DINKELMAN ROAD, JOINING OTTO VOLEK ROAD, JOIN STAPLETON ROAD, JOIN M13, JOIN N3 TURN RIGHT INTO WESTERN FREEWAY, TURN RIGHT INTO GREY STREET TURN LEFT INTO WEST STREET, TURN LEFT INTO WEST STREET, TURN LEFT INTO LEOPOLD STREET, TO CITY MARKET, UNIVERSITY AVENUE TURN RIGHT INTO RANK NO. 231 WARWICK AVENUE AND RETURN WITH WARWICK AVENUE TURN LEFT INTO CANNONGATE ROAD ALONG N3 OFF RAMP AND USING THE SAME ROUTE IN THE OPPOSITE DIRECTION AND PROCEED TO KWA-DABEKA "A" TAXI RANK.

#### 12.19 21004R2206RK00048119 - CLERMONT TO PINETOWN

FROM CLERMONT TAXI RANK TURN RIGHT INTO CLERMONT ROAD JOIN POSSELT ROAD JOIN SHEPSTONE ROAD, TURN RIGHT INTO CROMPTON STREET, TURN RIGHT INTO UNION LANE, TURN LEFT INTO GLENUGIE ROAD JOIN MOODIE STREET, TURN RIGHT INTO HILL STREET INTO HILL STREET TAXI RANK.

#### RETURN

FROM HILL STREET TURN LEFT INTO MOODIE STREET JOIN GLENUGIE ROAD, TURN RIGHT INTO LAUTH STREET, TURN LEFT INTO CROMPTON STREET, TURN LEFT INTO SHEPSTONE ROAD JOIN POSSELT ROAD JOIN CLERMONT ROAD TURN RIGHT INTO NORTH ROAD TO CLERMONT TAXI RANK.

#### 12.20 21004R2206P900048120 - CLERMONT TO WESTMEAD

FROM CLERMONT TAXI RANK TURN INTO CLERMONT ROAD JOIN POSSELT ROAD JOIN SHEPSTONE ROAD, TURN RIGHT INTO CROMPTON STREET, TURN RIGHT INTO LAUGHT STREET, TURN LEFT INTO GLENUGIE ROAD, TURN LEFT INTO OLD MAIN ROAD, JOIN RICHMOND ROAD, TURN RIGHT INTO TRAFFORD ROAD JOIN GOODWOOD ROAD, TURN LEFT INTO MAHOGANY ROAD A TO A DESIGNATED TAXI STOP AND RETURN ALONG THE SAME ROUTE TO CLERMONT TAXI RANK.

FROM CLERMONT TAXI RANK TURN RIGHT INTO CLERMONT ROAD JOIN POSSELT ROAD JOIN SHEPSTONE ROAD, TURN RIGHT INTO CROMPTON STREET, TURN RIGHT INTO LAUTH STREET, TURN LEFT INTO GLENUGIE ROAD, TURN RIGHT INTO OLD MAIN ROAD JOIN RICHMOND ROAD, TURN RIGHT INTO TRAFFORD ROAD JOIN HILLCLIMB ROAD TO MONZA TO A DESIGNATED TAXI STOP AND RETURN TO CLERMONT TAXI RANK ALONG THE SAME ROUTE.

FROM CLERMONT TAXI RANK TURN RIGHT INTO CLERMONT ROAD JOIN POSSELT ROAD SHEPSTONE ROAD, TURN RIGHT INTO CROMPTON STREET, TURN RIGHT INTO LAUTH STREET, TURN LEFT INTO GLENUGIE ROAD TURN RIGHT INTO ALD MAIN ROAD JOIN RICHMOND ROAD, TURN RIGHT INTO ALEXANDER ROAD, TURN LEFT TO MALCOLM ROAD, TURN RIGHT LITO CLARK ROAD, TURN LEFT INTO ALEXANDER ROAD TO A DESIGNATED TAXI STOP AND RETURN ALONG THE SAME ROUTE TO CLERMONT TAXI RANK.

#### 12.21 2206PC2206RK00050236 - KWADABEKA A TO PINETOWN

FROM KWADABEKA A TAXI RANK, PASSING KK HOSTEL TURN LEFT INTO NORTH ROAD, TURN LEFT INTO 3RD AVENUE JOINING DINKELMAN ROAD, TURN RIGHT INTO SHEPSTONE ROAD, TURN RIGHT INTO CROMPTON STREET, TURN RIGHT INTO UNION LANE, TURN LEFT INTO GLENUGIE ROAD JOINING MOODIE STREET, TURN LEFT INTO HILL STREET, INTO HILL STREET TAXI RANK AND RETURN WITH HILL STREET, TURN LEFT INTO MOODIE STREET JOIN GLENUGIE ROAD TURN RIGHT INTO LAUTH STREET, TURN LEFT INTO CROMPTON STREET, TURN LEFT INTO SHEPSTONE ROAD TURN RIGHT INTO DINKELMAN ROAD TURN LEFT INTO NORTH ROAD, AND PROCEED TO KWA-DABEKA A TAXI RANK.

#### 12.22 2206PC2206RK00050238 - KWADABEKA D TO PINETOWN

FROM KWA DABEKA, D TAXI RANK, PASSING KWA- DABEKA CLINIC TURN RIGHT INTO NORTH ROAD, TURN RIGHT INTO 3RD AVENUE JOIN DINKELMAN ROAD, TURN RIGHT INTO SHEPSTONE ROAD, TURN RIGHT INTO CROMPTON STREET, TURN RIGHT INTO UNION LANE, TURN LEFT INTO GLENUGIE ROAD JOIN MOODIE STREET, TURN RIGHT INTO HILL STREET, INTO HILL TAXI RANK AND RETURN WITH HILL STREET, TURN LEFT INTO MOODIE STREET JOIN GLENUGIE ROAD, TURN RIGHT INTO LAUTH STREET, TURN LEFT INTO CROMPTON STREET, TURN LEFT INTO SHEPSTONE ROAD, TURN RIGHT INTO DINKELMAN ROAD, TURN LEFT INTO 1ST AVENUE, LEFT INTO NORTH ROAD AND PROCEED TO KWA DABEKA "D" TAXI RANK.

#### 12.23 | 2206PC2206RK00050247 - KK HOSTEL TO WESTMEAD

FROM KK TAXI RANK TURN LEFT INTO NORTH ROAD, TURN RIGHT INTO 12TH STREET, JOIN DINKELMAN ROAD, TURN RIGHT INTO SHEPSTONE ROAD, TURN LEFT INTO CROMPTON STREET, TURN RIGHT INTO LAUTH STREET, TURN LEFT INTO GLENUGIE ROAD, TURN RIGHT INTO OLD MAIN ROAD, RICHMOND ROAD, TURN RIGHT INTO TRAFFORD STREET, JOIN GOODWOOD ROAD, TURN LEFT INTO MAHOGANY ROAD TO A DESIGNATED TAXI STOP AND RETURN ALONG THE SAME ROUTE TO KK TAXI RANK.

FROM KK TAXI RANK TURN LEFT INTO NORTH ROAD, TURN RIGHT INTO 12TH STREET JOIN DINKELMAN ROAD, TURN RIGHT INTO SHEPSTONE ROAD, TURN RIGHT INTO CROMPTON STREET, TURN RIGHT INTO LAUGHT STREET, TURN LEFT INTO GLENUGIE ROAD, TURN RIGHT INTO OLD MAIN ROAD, RICHMOND ROAD, TURN RIGHT INTO TRAFFORD STREET JOIN HILLCLIMB ROAD, TO MONZA ROAD TO A DESIGNATED TAXI STOP, AND RETURN ALONG THE SAME ROUTE TO KK TAXI RANK.

FROM KK TAXI RANK TURN LEFT INTO NORTH ROAD, TURN RIGHT INTO 3RD AVENUE JOIN DINKELMAN
ROAD, TURN RIGHT INTO SHEPSTONE ROAD, TURN RIGHT INTO CROMPTON STREET, TURN RIGHT INTO LAUGHT ROAD, TURN LEFT INTO GLENUGIE
ROAD, TURN RIGHT INTO OLD MAIN ROAD, RICHMOND ROAD, TURN RIGHT INTO ALEXANDER ROAD, TURN LEFT INTO MALCOM ROAD, TURN RIGHT
INTO CIRCUIT ROAD, TURN RIGHT INTO CLARK ROAD, TURN LEFT UNTO ALEXANDER ROAD TO A DESIGNATED TAXI STOP, AND RETURN ALONG THE
SAME ROUTE TO KK TAXI RANK.



LGKZNG08-2021-JUN REGION: ALL

1)	Application Number: APP0129940	2)	Gazette Number: LGKZNG08-2021-JUN	
3)	Applicant: LM NDLOVU ID NO. 7211130342088	4)	Applicant Address: B 1524 CODESA ROAD	
	Association: MSAHWENI TAXI OWNERS ASSOCIATION		ILLOVU T/SHIP	
			P O AMANZIMTOTI 4126	
5)	Existing Licence Holder: PB NDLOVU	6)	Existing Licence Holder Address:	
3)	ID NO. 6507115653089	0)	B 1524 ILLOVU T/SHIP	
			AMANZIMTOTI KWA ZULU NATAL	
7)	Type of application: DECEASED TRANSFER	٥\	4126 Operating Licence Number: LGKZN1103000968	
7) 9)	Vehicle Type: MINIBUS	8) 10)	1 X 15 (SEATED) + 0 (STANDING)	
11)	Region: NINGIZMU 1	10)	TX 13 (GEATED) + 0 (GTANDING)	
12.1	2209WC2209WC00053240 - ILLOVO TOWNSHIP			
	FROM CONDEV, RAINBOW PARK, ILLOVU TOWNSHIP ON ROUTE R603 IN TO	FROM CONDEV, RAINBOW PARK, ILLOVU TOWNSHIP ON ROUTE R603 IN TOWNSHIP SECTION A, B AND C AND PHASE 1-5 ALL ALONG APPROVED EXISTING UNNAMED ROAD WITHIN ILLOVU TOWNSHIP AND LEFT R603, SHOSI, TO JUNCTION WITH ROAD P242 RIGHT P242 WOODHOUSE TO ITS		
12.2	2209WC2209WC00053241 - MSAHWENI ADAMS MISSION RESERVE ON D1058, TO THOYANA RESERVE BANK, ALON	IC DOAD	D1050 EKLIZAMENI STODE TO ITS ILINICTION WITH D040 DICHT	
	P242 WOODHOUSE, TO ITS JUNCTION WITH ROAD P1971.	IG HOAD	D1056 ERUZAMENI STONE, TO 113 JUNCTION WITH F242, NIGHT	
12.3	2209WC2209WC00053242 - ENKANYISWENI. FROM OLD DIPPING TANK ADAMS MISSION ON D994 TO D995 OR B603 ALC	NG THE	SE BOUTES TO ITS JUNCTION WITH BOAD P242 I FET P242 TO ITS	
	FROM OLD DIPPING TANK ADAMS MISSION ON D994 TO D995 OR R603 ALONG THESE ROUTES TO ITS JUNCTION WITH ROAD P242, LEFT P242 TO ITS JUNCTION WITH P197-1.			
12.4	2209WC2209WC00053243 - FAKAZI FROM RANK AT FAKAZI SCHOOL ON D1060 TO ITS JUNCTION WITH LEFT R614, RIGHT P242 WITH ITS JUNCTION TO P197-1.			
12.5	2209WC2209WC00053244 - MKHAZENI RIVER BRIDGE FROM MKHAZENI RIVER BRIDGE ADAMS MISSION ALONG THE UNNAMED ROAD TO ITS JUNCTION WITH ROAD P242 RIGHT P242 WOODHOUSE, TO ITS JUNCTION WITH ROAD P197-1.			
12.6	2209WC2209WC00053245 - ZWELISHA FROM ZWELISHA RANK ADAMS MISSION ALONG UNNAMED ROAD TO ITS JUNCTION WITH D995 TO ITS JUNCTION WITH P242, LEFT P242 WOODHOUSE, TO ITS JUNCTION WITH ROAD P197-1.			
12.7	2209WC2206LS00053246 - MSAHWENI TO DURBAN.			
	7.1 FIRST ALTERNATE.			
	PROCEED FURTHER ON P242 BECOMING M37, OLD MAI N ROAD ALSO KNOW AS MOSS KOLNIK ROAD TO ITS JUNCTION WITH N2, THEN LEFT N2.			
	7.2. THE ALTERNATIVE TO N2:			
	MOSS KOLNICK DRIVE M37, ACROSS N2 INTO KINGSWAY ROAD, LEFT KINGSWAY ROAD (ALSO R102) PASS KINGSWAY HOSPITAL, LEFT HEATHER ROAD INTO HUDD ROAD, LEFT DICKENS ROAD, RIGHT N2:BOTH FIRST AND SECOND ALTERNATIVE INTO DURBAN.  7.3. N2 LEFT M4, LEFT MOORE ROAD, RIGHT GALE STREET, RIGHT BEREA ROADINTIO WEST STREET, RIGHT BROAD STREET, RIGHT SMITH STREE RIGHT RUSSEL STREET, LEFT ALEXANDRA STREET TO RANK 119 IN ALEXANDRA STREET AND RETURN FROM ALEXANDRA STREET RANK ACROS SMITH STREET INTO ON RAMP M4 ALONG THE SAME ROADS TO BOTH IT ALTERNATIVES IN REVERSE DIRECTION.			
12.8	2209WC2209WC00053247 - ISIPINGO FROM ISIPINGO, LEFT INTO P197 ALSO KNOW AS OLD MAIN ROAD BECOMING M35, LEFT PARDY ROAD, RIGHT HILLVIEW ROAD, ISIPINGO RANK AND RETURN ALONG THE SAME ROUTE IN THE OPPOSITE DIRECTION.			
12.9	2209WC2209WC00053248 - PROSPECTON			
	9.1. FIRST ALTERNATIVE.			
	B31 VIA KINGSWAY, P242 BECOMING M37 OR OSS KOLNICK DRIVE ACROSS N2 INTO R102 OR KINGSWAY ROAD, LEFT KINGSWAY ROAD BECOMING PROSPECTON ROAD TO ITS JUNCTION WITH JOYNER ROAD, RIGHT JOYNER ROAD TO ITS JUNCTION WITH THE AVENUE EAST, ALONG AVENUE EA ACROSS R102 OR PROSPECTON ROAD, INTO BALTEX ROAD, INTO THE AVENUE EAST RIGHT PROSPECTON ROAD AND RETURN TO JOYNER ROAD RIGHT N2 SOUTH ON RAMP.			
	ALTERNATIVE BACK TO BALTEX ROAD,			
	INTO THE AVENUE EAST RIGHT INTO PROSPECTON ROAD SOUTH BECOM	ING JOYI	NER ROAD LEFT ON RAMP N2 SOUTH AND RETURN ALONG THE N2.	
	9.2. SECOND ALTERNATIVE.			
	P242 BECOMING M37 OLD MAIN ROAD OR MOSS KOLNICK DRIVE, LEFT N2 RAMP PROSPECTON, RIGHT JOYNER ROAD, LEFT THE AVENUE EAST EITH RIGHT BALTEX ROAD, LEFT JEFFELS ROAD, JOYNER ROAD LEFT TO ON R.	IER THRO	DUGH PROSPECTON ROAD AND RETURN TO JOYNER ROAD OR	
	•			



**REGION: ALL** 

| 12.10 | 2209WC2206QO00053250 - 10. MSAHWENI TO AMANZIMTOTI.

10.1. FIRST ALTERNATIVE.

P242 INTO M37 RIGHT INTO KINGSWAY TO RANK OPPOSITE RAILWAY STATION AND PROCEED ALONG KINGSWAY RIGHT NDONGENI DRIVE, LEFT RIVERSIDE ROAD, RIGHT ISUNDU DRIVE, RIGHT ADAMS ROAD LEFT TO KINGSWAY AND RETURN ALONG THE SAME ROUTE.

10.2. SECOND ALTERNATIVE.

P242 INTO BLAZEWAY, RIGHT UMDONI ROAD, LEFT LEWIS DRIVE, LEFT NELSON ROAD, LEFT ADAMS ROAD, RIGHT KINGSWAY AND RANK AT STATION AND RETURN ON THE SAME ROUTE.

RESTRICTION: ALL ROUTE IN B ARE RESTRICTED FROM PICKING BEYOUND THE JUNCTION OF ROAD P242 AND P197-1 FROM ANY ROUTE IN A TO THEIR DESTINATION AND ON RETURN TRIPS TO THEIR DESTINY UNTIL JUNCTION ARE REACHED NO PASSENGERS TO BE SET DOWN PRIOR TO THE ABOVE.



**REGION: ALL** 

1)	Application Number: APP0129941	2)	Gazette Number: LGKZNG08-2021-JUN	
3)	Applicant: LM NDLOVU ID NO. 7211130342088	4)	Applicant Address: B 1524 ILLOVU T/SHIP	
	Association: MSAHWENI TAXI OWNERS ASSOCIATION		P O AMANZIMTOTI	
			DURBAN KWA-ZULU NATAL	
_,	Estables Manage Haldes DD NDI OVAL		4126	
5)	Existing Licence Holder: PB NDLOVU ID NO. 6507115653089	6)	Existing Licence Holder Address: B 1524 ILLOVU T/SHIP	
			AMANZIMTOTI KWA ZULU NATAL	
7)	Type of application: DECEASED TRANSFER	8)	4126 Operating Licence Number: LGKZN1103000571	
9)	Vehicle Type: MINIBUS	10)	1 X 15 (SEATED) + 0 (STANDING)	
11)	Region: NINGIZMU 1	10)	. 7. 10 (02.11.25) 1. 0 (0.11.11.11.11.11.1)	
12.1	2209WC2209WC00053240 - ILLOVO TOWNSHIP			
	FROM CONDEV, RAINBOW PARK, ILLOVU TOWNSHIP ON ROUTE R603 IN TO EXISTING UNNAMED ROAD WITHIN ILLOVU TOWNSHIP AND LEFT R603, SHO JUNCTION WITH P197 (OLD NORTH COAST ROAD).			
12.2	2209WC2209WC00053241 - MSAHWENI ADAMS MISSION RESERVE ON D1058, TO THOYANA RESERVE BANK, ALON P242 WOODHOUSE, TO ITS JUNCTION WITH ROAD P1971.	G ROAD	D1058 EKUZAMENI STORE, TO ITS JUNCTION WITH P242, RIGHT	
12.3	2209WC2209WC00053242 - ENKANYISWENI. FROM OLD DIPPING TANK ADAMS MISSION ON D994 TO D995 OR R603 ALONG THESE ROUTES TO ITS JUNCTION WITH ROAD P242, LEFT P242 TO ITS JUNCTION WITH P197-1.			
12.4	2209WC2209WC00053243 - FAKAZI FROM RANK AT FAKAZI SCHOOL ON D1060 TO ITS JUNCTION WITH LEFT R614, RIGHT P242 WITH ITS JUNCTION TO P197-1.			
12.5	2209WC2209WC00053244 - MKHAZENI RIVER BRIDGE FROM MKHAZENI RIVER BRIDGE ADAMS MISSION ALONG THE UNNAMED ROAD TO ITS JUNCTION WITH ROAD P242 RIGHT P242 WOODHOUSE, TO ITS JUNCTION WITH ROAD P197-1.			
12.6	2209WC2209WC00053245 - ZWELISHA FROM ZWELISHA RANK ADAMS MISSION ALONG UNNAMED ROAD TO ITS JUNCTION WITH D995 TO ITS JUNCTION WITH P242, LEFT P242 WOODHOUSE, TO ITS JUNCTION WITH ROAD P197-1.			
12.7	2209WC2206LS00053246 - MSAHWENI TO DURBAN.			
	7.1 FIRST ALTERNATE.	7.1 FIRST ALTERNATE.		
	PROCEED FURTHER ON P242 BECOMING M37, OLD MAI N ROAD ALSO KNOW AS MOSS KOLNIK ROAD TO ITS JUNCTION WITH N2, THEN LEFT N2.			
	7.2. THE ALTERNATIVE TO N2:			
	MOSS KOLNICK DRIVE M37, ACROSS N2 INTO KINGSWAY ROAD, LEFT KINGSWAY ROAD (ALSO R102) PASS KINGSWAY HOSPITAL, LEFT HEATHER ROAD INTO HUDD ROAD, LEFT DICKENS ROAD, RIGHT N2:BOTH FIRST AND SECOND ALTERNATIVE INTO DURBAN.			
	7.3. N2 LEFT M4, LEFT MOORE ROAD, RIGHT GALE STREET, RIGHT BEREA ROADINTIO WEST STREET, RIGHT BROAD STREET, RIGHT SMITH STREET, RIGHT RUSSEL STREET, LEFT ALEXANDRA STREET TO RANK 119 IN ALEXANDRA STREET AND RETURN FROM ALEXANDRA STREET RANK ACROSS SMITH STREET INTO ON RAMP M4 ALONG THE SAME ROADS TO BOTH IT ALTERNATIVES IN REVERSE DIRECTION.			
12.8	2209WC2209WC00053247 - ISIPINGO FROM ISIPINGO, LEFT INTO P197 ALSO KNOW AS OLD MAIN ROAD BECOMING M35, LEFT PARDY ROAD, RIGHT HILLVIEW ROAD, ISIPINGO RANK AND RETURN ALONG THE SAME ROUTE IN THE OPPOSITE DIRECTION.			
12.9	2209WC2209WC00053248 - PROSPECTON			
	9.1. FIRST ALTERNATIVE.			
	B31 VIA KINGSWAY, P242 BECOMING M37 OR OSS KOLNICK DRIVE ACROSS PROSPECTON ROAD TO ITS JUNCTION WITH JOYNER ROAD, RIGHT JOYNE ACROSS R102 OR PROSPECTON ROAD, INTO BALTEX ROAD, INTO THE AVERIGHT N2 SOUTH ON RAMP.	R ROAD	TO ITS JUNCTION WITH THE AVENUE EAST, ALONG AVENUE EAST	
	ALTERNATIVE BACK TO BALTEX ROAD,			
	INTO THE AVENUE EAST RIGHT INTO PROSPECTON ROAD SOUTH BECOMI	NG JOYI	NER ROAD LEFT ON RAMP N2 SOUTH AND RETURN ALONG THE N2.	
	9.2. SECOND ALTERNATIVE.			
	P242 BECOMING M37 OLD MAIN ROAD OR MOSS KOLNICK DRIVE, LEFT N2 RAMP PROSPECTON, RIGHT JOYNER ROAD, LEFT THE AVENUE EAST EITH RIGHT BALTEX ROAD, LEFT JEFFELS ROAD, JOYNER ROAD LEFT TO ON RA	ER THRO	DUGH PROSPECTON ROAD AND RETURN TO JOYNER ROAD OR	



**REGION: ALL** 

| 12.10 | 2209WC2206QO00053250 - 10. MSAHWENI TO AMANZIMTOTI.

10.1. FIRST ALTERNATIVE.

P242 INTO M37 RIGHT INTO KINGSWAY TO RANK OPPOSITE RAILWAY STATION AND PROCEED ALONG KINGSWAY RIGHT NDONGENI DRIVE, LEFT RIVERSIDE ROAD, RIGHT ISUNDU DRIVE, RIGHT ADAMS ROAD LEFT TO KINGSWAY AND RETURN ALONG THE SAME ROUTE.

10.2. SECOND ALTERNATIVE.

P242 INTO BLAZEWAY, RIGHT UMDONI ROAD, LEFT LEWIS DRIVE, LEFT NELSON ROAD, LEFT ADAMS ROAD, RIGHT KINGSWAY AND RANK AT STATION AND RETURN ON THE SAME ROUTE.

RESTRICTION: ALL ROUTE IN B ARE RESTRICTED FROM PICKING BEYOUND THE JUNCTION OF ROAD P242 AND P197-1 FROM ANY ROUTE IN A TO THEIR DESTINATION AND ON RETURN TRIPS TO THEIR DESTINY UNTIL JUNCTION ARE REACHED NO PASSENGERS TO BE SET DOWN PRIOR TO THE ABOVE.



**REGION: ALL** 

1)	Application Number: APP0129943	2)	Gazette Number: LGKZNG08-2021-JUN
3)	Applicant: LM NDLOVU ID NO. 7211130342088 Association: ILLOVU ADAMS TAXI ASSOCIATION	4)	Applicant Address: B 1524 ILLOVU T/SHIP P O AMANZIMTOTI DURBAN KWA-ZULU NATAL 4126
5)	Existing Licence Holder: PB NDLOVU ID NO. 6507115653089	6)	Existing Licence Holder Address: B 1524 ILLOVU T/SHIP AMANZIMTOTI KWA ZULU NATAL
			4126
7)	Type of application: DECEASED TRANSFER	8)	Operating Licence Number: LGKZN1103000014
9)	Vehicle Type: MINIBUS	10)	1 X 15 (SEATED) + 0 (STANDING)
11)	Region: NINGIZMU 1		
12.1	2209WC2209WC00053551 - ILLOVU TOWNSHIP TO UMBUMBULU FROM APPROVED TAXI RANK IN ILLOVU TOWNSHIP PASS KWASHOZI STORI SBUSISIWE HIGH SCHOOL, AND TURN RIGHT INTO P725 ROAD LEADING INT		
12.2	2209WC2206LS00053549 - ILLOVO TOWNSHIP TO PROSPECTION FROM APPROVED TAXI RANK SITUATED AT RAINBOW PARK ILLOVU TOWNS (GRAVEL ROAD) AND TURN LEFT INTO ROAD 10160 AND TURN RIGHT INTO I ROAD (D995) PASS WOODHOUSE STORE INTO MOSS KOLNIK ROAD, CROSS HOSPITAL AND CROSS UMBONGITWINI RIVER AND FIND PROSPECTION RO, ROBOTS AT THE CROSS SECTION OF JOINER ROAD AND PROSPECTION RO LEFT HAND SIDE AND TURN RIGHT INTO JOINER ROAD SURROUNDING TOY ROAD AND TURN RIGHT INTO AN APPROVED TAXI RANK NEAR HOME AFFAI	R603 PA S N2 BRII AD PASS DAD, TUF OTA MA	SS KWA SHOZI STORE TURN RIGHT INTO M37, PASS SHALENI DGE AND TURN LEFT INTO KINGSWAY ROAD, PASS KINGSWAY S HOME AFFAIRS OFFICES ON THE LEFT HAND SIDE CROSS THE RN RIGHT INTO EAST THE AVE, PASS CALTEX GARAGE ON THE NUFACTURING COUNTRY AND TURN LEFT INTO PROSPECTION
12.3	2209WC2209WC00053545 - ILLOVO TOWNSHIP - ISIPINGO FROM ILLOVU TAXI RANK SITUATED AT RAINBOW PARK IN ILLOVU TOWNSH (GRAVEL ROAD) AND TURN LEFT INTO 10163 AND TURN RIGHT INTO R603 A INTO M37, PASS SHELENI ROAD (D995) AND PASS WOODHOUSE STORE. TU ROAD, PASS KWA MBONGWA STORES, CROSS UMBONGITWINI BRIIDGE AND COAST ROAD, CROSS THE ROBOTS AT PLAT DRIVE AND OLD SOUTH COAST RIGHT INTO HILLVIEW ROAD AND TURN LEFT INTO HILLVIEW PLACE WHERE	ND TURI RN LEFT CROSS T ROAD	N RIGHT INTO 10080 AND TURN LEFT INTO 10070 AND TURN RIGHT I INTO MASON ROAD, TURN RIGHT INTO OLD SOUTH COAST 8 ROBOTS AND THE INTERSECTION OF M35 AND OLD SOUTH AND TURN LEFT AT THE ROBOTS AT PARDY ROAD AND TURN
12.4	2209WC2206QO00053548 - ILLOVO TOWNSHIP TO AMANZIMTOTI. FROM APPROVED TAXI RANK AT RAINBOW PARK SITUATED ALONG R603 IN ROAD AND TURN RIGHT INTO 10080 AND CONTINUE INTO ROAD 83803 AND BHEKULWANDLE RESERVE AND TURN LEFT INTO SCHOOL ROAD, CROSS N INTO AN APPROVED TAXI RANK IN AMANZIMTOTI NEAR RAILWAY STATION A	UNNAME 2 FREEV	ED GRAVEL ROAD AND TURN RIGHT INTO SEADONE ROAD PASS WAY BRIDGE AND LEFT INTO KINGSWAY ROAD AND TURN RIGHT
12.5	2209WC2209WC00053550 - ILLOVO TOWNSHIP TO WINKLESPRUIT FROM APPROVED TAXI RANK SITUATED AT RAINBOW PARK IN ILLOVU TOW 7 (GRAVEL ROAD) AND TURN LEFT INTO ROAD 10163 AND TURN RIGHT INTO ILLOVU TOWNSHIP MUNICIPALITY OFFICES ON THE RIGHT HAND SIDE, PAS TESTING GROUNDS ON THE LEFT HAND SIDE AND TURN RIGHT INTO KINGS RANK OPPOSITE PICK 'N PAY SHOPPING CENTRE AND RETURN.	S ENGE	ND TURN RIGHT INTO 10080 AND TURN LEFT INTO R603, PASS N GARAGE ON THE RIGHT HAND SIDE , PASS WINKLESPRUIT



1)	Application Number: APP0129944	2)	Gazette Number: LGKZNG08-2021-JUN	
3)	Applicant: LM NDLOVU ID NO. 7211130342088 Association: MSAHWENI TAXI OWNERS ASSOCIATION	4)	Applicant Address: B 1524 ILLOVU T/SHIP P O AMANZIMTOTI DURBAN KWA-ZULU NATAL 4126	
5)	Existing Licence Holder: PB NDLOVU ID NO. 6507115653089	6)	Existing Licence Holder Address: B 1524 ILLOVU T/SHIP AMANZIMTOTI KWA ZULU NATAL	
7)	Type of application: DECEASED TRANSFER	8)	4126 Operating Licence Number: LGKZN1103000819	
9)	Vehicle Type: MINIBUS	10)	1 X 15 (SEATED) + 0 (STANDING)	
11)	Region: NINGIZMU 1			
12.1	2209WC2209WC00053240 - ILLOVO TOWNSHIP FROM CONDEV, RAINBOW PARK, ILLOVU TOWNSHIP ON ROUTE R603 IN T EXISTING UNNAMED ROAD WITHIN ILLOVU TOWNSHIP AND LEFT R603, SH JUNCTION WITH P197 (OLD NORTH COAST ROAD).	OWNSHI IOSI, TO	P SECTION A, B AND C AND PHASE 1-5 ALL ALONG APPROVED JUNCTION WITH ROAD P242 RIGHT P242 WOODHOUSE TO ITS	
12.2	2209WC2209WC00053241 - MSAHWENI ADAMS MISSION RESERVE ON D1058, TO THOYANA RESERVE BANK, ALON P242 WOODHOUSE, TO ITS JUNCTION WITH ROAD P1971.	NG ROAD	D1058 EKUZAMENI STORE, TO ITS JUNCTION WITH P242, RIGHT	
12.3	2209WC2209WC00053242 - ENKANYISWENI. FROM OLD DIPPING TANK ADAMS MISSION ON D994 TO D995 OR R603 ALC JUNCTION WITH P197-1.	ONG THE	SE ROUTES TO ITS JUNCTION WITH ROAD P242, LEFT P242 TO ITS	
12.4	2209WC2209WC00053243 - FAKAZI FROM RANK AT FAKAZI SCHOOL ON D1060 TO ITS JUNCTION WITH LEFT R	614, RIG	HT P242 WITH ITS JUNCTION TO P197-1.	
12.5	2209WC2209WC00053244 - MKHAZENI RIVER BRIDGE FROM MKHAZENI RIVER BRIDGE ADAMS MISSION ALONG THE UNNAMED ROAD TO ITS JUNCTION WITH ROAD P242 RIGHT P242 WOODHOUSE, TO ITS JUNCTION WITH ROAD P197-1.			
12.6	2209WC2209WC00053245 - ZWELISHA FROM ZWELISHA RANK ADAMS MISSION ALONG UNNAMED ROAD TO ITS JUNCTION WITH D995 TO ITS JUNCTION WITH P242, LEFT P242 WOODHOUSE, TO ITS JUNCTION WITH ROAD P197-1.			
12.7	2209WC2206LS00053246 - MSAHWENI TO DURBAN.			
	7.1 FIRST ALTERNATE.			
	PROCEED FURTHER ON P242 BECOMING M37, OLD MAI N ROAD ALSO KNOW AS MOSS KOLNIK ROAD TO ITS JUNCTION WITH N2, THEN LEFT N2.			
	7.2. THE ALTERNATIVE TO N2:  MOSS KOLNICK DRIVE M37, ACROSS N2 INTO KINGSWAY ROAD, LEFT KINGSWAY ROAD (ALSO R102) PASS KINGSWAY HOSPITAL, LEFT HEATHER ROAD INTO HUDD ROAD, LEFT DICKENS ROAD, RIGHT N2:BOTH FIRST AND SECOND ALTERNATIVE INTO DURBAN.			
	7.3. N2 LEFT M4, LEFT MOORE ROAD, RIGHT GALE STREET, RIGHT BEREA ROADINTIO WEST STREET, RIGHT BROAD STREET, RIGHT SMITH STREET, RIGHT RUSSEL STREET, LEFT ALEXANDRA STREET TO RANK 119 IN ALEXANDRA STREET AND RETURN FROM ALEXANDRA STREET RANK ACROSS SMITH STREET INTO ON RAMP M4 ALONG THE SAME ROADS TO BOTH IT ALTERNATIVES IN REVERSE DIRECTION.			
12.8	2209WC2209WC00053247 - ISIPINGO FROM ISIPINGO, LEFT INTO P197 ALSO KNOW AS OLD MAIN ROAD BECOMING M35, LEFT PARDY ROAD, RIGHT HILLVIEW ROAD, ISIPINGO RANK AND RETURN ALONG THE SAME ROUTE IN THE OPPOSITE DIRECTION.			
12.9	2209WC2209WC00053248 - PROSPECTON			
	9.1. FIRST ALTERNATIVE.			
	B31 VIA KINGSWAY, P242 BECOMING M37 OR OSS KOLNICK DRIVE ACROS PROSPECTON ROAD TO ITS JUNCTION WITH JOYNER ROAD, RIGHT JOYNI ACROSS R102 OR PROSPECTON ROAD, INTO BALTEX ROAD, INTO THE AVRIGHT N2 SOUTH ON RAMP.	ER ROAD	TO ITS JUNCTION WITH THE AVENUE EAST, ALONG AVENUE EAST	
	ALTERNATIVE BACK TO BALTEX ROAD,			
	INTO THE AVENUE EAST RIGHT INTO PROSPECTON ROAD SOUTH BECOM	ING JOY	NER ROAD LEFT ON RAMP N2 SOUTH AND RETURN ALONG THE N2.	
	9.2. SECOND ALTERNATIVE.			
	P242 BECOMING M37 OLD MAIN ROAD OR MOSS KOLNICK DRIVE, LEFT N2 RAMP PROSPECTON, RIGHT JOYNER ROAD, LEFT THE AVENUE EAST EITH RIGHT BALTEX ROAD, LEFT JEFFELS ROAD, JOYNER ROAD LEFT TO ON R	IER THR	OUGH PROSPECTON ROAD AND RETURN TO JOYNER ROAD OR	



REGION: ALL

| 12.10 | 2209WC2206QO00053250 - 10. MSAHWENI TO AMANZIMTOTI.

10.1. FIRST ALTERNATIVE.

P242 INTO M37 RIGHT INTO KINGSWAY TO RANK OPPOSITE RAILWAY STATION AND PROCEED ALONG KINGSWAY RIGHT NDONGENI DRIVE, LEFT RIVERSIDE ROAD, RIGHT ISUNDU DRIVE, RIGHT ADAMS ROAD LEFT TO KINGSWAY AND RETURN ALONG THE SAME ROUTE.

10.2. SECOND ALTERNATIVE.

P242 INTO BLAZEWAY, RIGHT UMDONI ROAD, LEFT LEWIS DRIVE, LEFT NELSON ROAD, LEFT ADAMS ROAD, RIGHT KINGSWAY AND RANK AT STATION AND RETURN ON THE SAME ROUTE.

RESTRICTION: ALL ROUTE IN B ARE RESTRICTED FROM PICKING BEYOUND THE JUNCTION OF ROAD P242 AND P197-1 FROM ANY ROUTE IN A TO THEIR DESTINATION AND ON RETURN TRIPS TO THEIR DESTINY UNTIL JUNCTION ARE REACHED NO PASSENGERS TO BE SET DOWN PRIOR TO THE ABOVE.



LGKZNG08-2021-JUN REGION: ALL

1)	Application Number: APP0129955	2)	Gazette Number: LGKZNG08-2021-JUN
3)	Applicant: S HUSSAIN	4)	Applicant Address:
	ID NO. 7203175272080 Association: PHOENIX TAXI ASSOCIATION		38 RUSTFERN SQUARE REDFERN
			PHOENIX
5)	Existing Licence Holder: NOT APPLICABLE	6)	4068 Existing Licence Holder Address:
3,	ID NO. NOT APPLICABLE	0,	NOT APPLICABLE
7)	Type of application: NEW OPERATING LICENCE	8)	Operating Licence Number: 1267623
9)	Vehicle Type: MINIBUS TAXI	10)	1 X 9-16 (SEATED) + 0 (STANDING)
11)	Region: GREATER NORTH		
12.1	KZPRERC2759398 - PHOENIX INNER CIRCLE ROUTE UNIT 1 - UNIT 13 FROM PHOENIX TAXI RANK NO.86 INTO PANDORA ROAD, PICK UP PASSENGERS, LEFT TO LONGCROFT ROAD, PICK UP PASSENGERS, RIGHT TO PHOENIX HIGHWAY, PICK UP PASSENGERS, RIGHT TO LONG BURY, PICK UP PASSENGERS, CROSS PHOENIX HIGHWAY TO LENHAM DRIVE PICK UP PASSENGERS, LEFT TO FERNHAM DRIE, PICK UP PASSENGERS INTO INDUSTRIAL PARK DRIVE PICK UP PASSENGERS LEFT TO HUNSLET DRIVE PICK UP PASSENGERS, RIGHT TO ABERDARE DRIVE PICK UP PASSENGERS RIGHT TO PHOENIX HIGHWAY, PICK UP PASSENGERS TO HILLHEAD DRIVE RIGHT TO WHITE HOUSE AND RETURN TO PHOENIX ON THE SAME ROUTE.		
12.2	KZPRERC2759447 - INNER CIRCLE UNIT 1, 2, 3, 4, 7 AND 8 FROM PHOEMIX TAXI RANK NO.86, LEFT TO LONGCROFT PICK UP PASSENGERS, RIGHT TO PHOENIX HIGHWAY PICK UP PASSENGERS, RIGHT TO RIDGECRORT DRIVE PICK UP PASSENGERS, RIGHT TO LONGBURRY DRIVE PICK UP PASSENGERS, LEFT TO CROFTBURY DRIVE PICK UP PASSENGERS, LEFT TO EASTBURY DRIVE PICK UP PASSENGERS, RIGHT TO WHITE HOUSE SHOPPING CENTRE. FROM WHITE HOUSE SHOPPING CENTRE INTO R103 LEFT INTO PHOENIX HIGHWAY, LEFT TO GREENBURY DRIVE, LEFT TO DALEVIEW DRIVE, LEFT TO STONEBRIDGE DRIVE AGAIN, RIGHT TO GREENBURY DRIVE, LEFT TO TOWER ROAD, LEFT TO CARDINAL ROAD, RIGHT TO STONEBRIDGE DRIVE, LEFT TO ACARA STREET, LEFT TO STONEBRIDGE DRIVE, LEFT TO PHOENIX HIGHWAY, RIGHT TO PANDORA INTO PHOENIX PLAZA TAXI RANK NO.86.		
12.3	KZPRERC2759496 - INNER CIRCLE UNIT 1, 2, 3, 4, 5, 6, 7, 8, 9, 10, 11, 12 AND 13 FROM PHOENIX TAXI RANK NO, 86 TO PANDORA ROAD, RIGHT TO LONGCROFT PICK UP PASSENGERS, RIGHT TO LONGBURY DRIVE PICK UP PASSENGERS, INTO LENHAM DRIVE PICK UP PASSENGERS, LEFT TO BROOKSTONE DRIVE PICK UP PASSENGERS AND RETURN AT THE CLINIC, PICK UP PASSENGERS, LEFT TO FERNHAM DRIVE PICK UP PASSENGERS, LEFT TO PHOENIX INDUTRIAL PARK PICK UP PASSENGERS RIGHT TO PHOENIX HIGHWAY PICK UP PASSENGERS LEFT TO CLAYFIELD DRIVE PICK UP PASSENGERS, LEFT TO CRANBROOK DRIVE PICK UP PASSENGERS, RIGHT TO ROCKFORD DRIVE, LEFT TO REDBURY DRIVE, LEFT TO RUSTON PLACE PICK UP PASSENGERS, LEFT TO PHOENIX HIGHWAY PICK UP PASSENGERS, RIGHT TO RIOS INTO WHITE HOUSE AND RETURN ON THE SAME ROUTE.		
12.4	KZPRERC2759545 - INNER CIRCLE UNTI 13, 14, 15 AND 16 FROM PHOENIX PLAZA TAXI RANK NO.86, RIGHT TO PANDORA STREET PICK UP PASSENGERS, RIGHT TO PHATHEON STREET PICK UP PASSENGERS, RIGHT TO J G CHAMPION DRIVE PICK UP PASSENGERS, RIGHT TO BRAISFORD AVENUE PICK UP PASSENGERS INTO TATFORD AVENUE PICK UP PASSENGERS, RIGHT TO LENHAM DRIVE PICK UP PASSENGERS, LEFT TO RUEFORD AVENUE PICK UP PASSENGERS, RIGHT TO LENHAM DRIVE PICK UP PASSENGERS, LEFT TO SURFORD AVENUE PICK UP PASSENGERS, RIGHT TO LENHAM DRIVE PICK UP PASSENGERS, RIGHT TO MEDLEN ROAD PICK UP PASSENGERS, RIGHT TO ESLEEN CRESCENT PICK UP PASSENGERS, RIGHT TO PASSENGERS, LEFT TO NORTHCROFT DRIVE PICK UP PASSENGERS, LEFT TO ESLEEN CRESCENT PICK UP PASSENGERS, LEFT TO ESLEEN CRESCENT PICK UP PASSENGERS, LEFT TO WESTHAM DRIVE, PICK UP PASSENGERS, LEFT TO EXHAM POAD, PICK UP PASSENGERS, LEFT TO WESTHAM BOAD, PICK UP PASSENGERS, LEFT TO WESTHAM ROAD, PICK UP PASSENGERS RIGHT TO CHIPPENHAM ROAD, PICK UP PASSENGERS RIGHT TO WESTHAM ROAD, PICK UP PASSENGERS LEFT TO HEXAM ROAD, PICK UP PASSENGERS RIGHT TO WESTHAM ROAD, PICK UP PASSENGERS RIGHT TO WESTHAM PLACE, PICK UP PASSENGERS LEFT TO HEXAM, LEFT TO TWICKENHAM PLACE PICK UP PASSENGERS LEFT TO DESCRIPTION BROOKSFERN ROAD, PICK UP PASSENGERS RIGHT TO WESTHAM ROAD, PICK UP PASSENGERS LEFT TO HEXAM, LEFT TO TWICKENHAM PLACE PICK UP PASSENGERS LEFT TO HEXAM, LEFT TO TWICKENHAM PLACE PICK UP PASSENGERS LEFT TO HEXAM, LEFT TO TO WESTHAM ROAD PICK UP PASSENGERS LEFT TO HEXAM, LEFT TO THOENIX HIGHWAY RIGHT TO PHATHEON INTO PHOENIX PLAZA TAXI RANK NO.86.		
12.5	KZPRERC2759594 - PALM VIEW ROUTE INNER CIRCLE UNIT 20, 21, 23 AND 25 FROM PHOENIX PLAZA TAXI RANK NO.86 LEFT TO PERGUSUS ROAD PICK UP PASSENGERS, RIGHT TO PHOENIX HIGHWAY PICK UP PASSENGERS, LEFT TO HANNAFORD DRIVE PICK UP PASSENGERS, RIGHT TO CANEHAVEN DRIVE PICK UP PASSENGERS, RIGHT TO JG CHAMPION DRIVE PICK UP PASSENGERS, LEFT TO PALMVIEW DRIVE PICK UP PASSENGERS, RIGHT TO TRENANCE PARK DRIVE PICK UP PASSENGERS, LEFT TO CENTRAL PAR DRIVE PICK UP PASSENGERS LEFT TO PALMVIEW DRIVE PICK UP PASSENGERS RIGHT TO JG CHAMPION DRIVE PICK UP PASSENGERS, LEFT TO CANEHAVEN DRIVE PICK UP PASSENGERS, LEFT TO HANNAFORD DRIVE PICK UP PASSENGERS RIGHT TO PHOENIX HIGHWAY PICK UP PASSENGERS, LEFT TO LONGCROFT, RIGHT TO PANDORA ROAD TO PHOENIX TAXI RANK NO.86 IN PHOENIX PLAZA.		
12.6	KZPRERC2759643 - TERRANCE MANOR ROUTE UNTI 15, 19, 20, 23 AND 24 FROM PHOENIX PLAZA RANK NO.86 PICK UP PASSENGERS, RIGHT TO PANDORA ROAD PICK UP PASSENGERS RIGHT TO PHARTHENON STREET PICK UP PASSENGERS RIGHT TO CHARTFORD DRIVE PCICK UP PASSENGERS, RIGHT TO CHARTFORD DRIVE PICK UP PASSENGERS, LEFT TO SUNFORD DRIVE PICK UP PASSENGERS, RIGHT TO ALLENFORD DRIVE PICK UP PASSENGERS, LEFT TO DIPSIDE ROAD PICK UP PASSENGERS, LEFT TO HANNAFORD DRIVE PICK UP PASSENGERS, LEFT TO CANEHAVEN DRIVE PICK UP PASSENGERS, INTO BROOKDALE DRIVE PICKUP PASSENGERS, LEFT TO CARDHAM DRIVE AND RETURN ON CARDHAM DRIVE TO JOIN CRESTBROOK DRIVE, LEFT TO PALMVIEW DRIVE PICK UP PASSENGERS LEFT TO TENANCE PARK DRIVE PICK UP PASSENGERS, RIGHT TO CENTRAL PARK DRIVE PICKUP PASSENGERS, RIGHT TOPALMVIEW DRIVE PICKUP PASSENGERS, RIGHT TO CRESTBROOK DRIVE PICK UP PASSENGERS, LEFT TO BROOKDALE DRIVE PICK UP PASSENGERS TO CANEHAVEN DRIVE PICK UP PASSENGERS, RIGHT TO HANNAFORD DRIVE PICK UP PASSENGERS, RIGHT TO PHOENIX HIGHWAY, PICK UP PASSENGERS, LEFT TO LONGCROFT, RIGHT TO PANDORA STREET TO PHOENIX TAXI RANK NO.86 IN PHOENIX PLAZA.		
12.7	KZPRERC2759692 - UNIT 17, 18, 19, 20, 21 AND 22 FROM PHOENIX TAXI RANK NO. 86 IN PHOENIX PLAZA, PICK UP PASSENGER HIGHWAY PICK UP PASSENGERS, LEFT TO STANMORE DRIVE PICK UP PASSENGERS, LEFT TO FORESTHAVEN DRIVE PIPASSENGERS, LEFT TO GARSENGERS, LEFT TO GARPICK UP PASSENGERS, LEFT TO CAMPICK UP PASSENGERS, LEFT TO CAN PICK UP PASSENGERS, LEFT TO CAN PICK UP PASSENGERS, LEFT TO CAN ELAVEN DRIVE PICK UP PASSENGERS HANNAFORD DRIVE PICK UP PASSENGERS, RIGHT TO PHOENIX HIGHWAY, TO PHOENIX TAXI RANK IN PHOENIX PLAZA.	SENGER CK UP P NEHAVE! S, LEFT T	S, LEFT TO GROVE END DRIVE PICK UP PASSENGERS, LEFT TO  ASSENGERS, RIGHT TO VIEWHAVEN DRIVE PICK UP  N DRIVE PICK UP PASSENGERS, LEFT TO FOREST HAVEN DRIVE  TO FOREST HAVEN DRIVE PICK UP PASSENGERS, RIGHT TO



**REGION: ALL** 

12.8

KZPRERC2759741 - PHOENIX TO VERULAM FROM PHOENIX PLAZA TAXI RANK NO.86 TOPHOENIX HIGHWAY PCIK UP PASSENGER, TO RANK NO.103 PICK UP PASSENGERS, RIGHT TO WHITEHOUSE PICK UP POINT, PICK UP PASSENGERS CONTINUE TO MT EDGECOMBE PICK UP POINT PICK UP PASSENGERS CONTINUE ON R103, LEFT TO M27 (JABU NGCOBO DRIVE) INTO IRELAND STREET VERULAM AND RETURN ON THE SAME ROUTE.

PHOENIX TO VERULAM (ALTERNATIVE ROUTE)
FROM PHOENIX TAXI RANK NO.86 PICK UP PASSENGERS LEFT TO PEGASUS STREET PICK UP PASSENGERS LEFT TO PHOENIX HIGHWAY PCIK UP
PASSENGERS RIGHT TO INDUSTRIAL PARK PICK UP PASSENGERS, RIGHT TO FERNHAM DRIVE PICK UP PASSENGERS, LEFT TO LENHAM DRIVE PICK
UP PASSENGERS, LEFT TO JG CHAMPION DRIVE PICK UP PASSENGERS, LEFT TO R102 (GOPALAL HURBANS) RIGHT TO M27, LEFT RO IRELNAD STREET TAXI RANK IN VERULAM.

RETURN ROUTE
FROM IRELAND STREET TAXI RANK IN VERULAM, INTO M27 (JABU NGCOBO) RIGHT TO OLD MAIN ROAD, RIGHT TO PHOENIX PLAZA TAXI RANK IN
PHOENIX PLAZA.

12.9 KZPRERC2759790 - PHOENIX TO MT EDGECOMBE

REPRENCE/199790 - FRICEINA TO MIT EDGECOMBE
FROM PHOENIX TAXI RANK NO.86 IN PHOENIX PLAZA PICK UP PASSENGERS LEFT TO PANDORA STREET PICK UP PASSENGERS LEFT TO
PARTHENON PICK UP PASSENGERS RIGHT TO PHOENIX HIGHWAY PICK UP PASSENGERS RIGHT TO R102, LEFT TO SIPHOSETHU ROAD, LEFT TO
FLANDERS DRIVE TO FLANDERS MALL IN MT. EDGECOMBE AND RETURN TO PHOENIX PLAZA TAXI RANK NO.86 IN PHOENIX PLAZA ON THE SAME

12.10

KZPRERC2759839 - PHOENIX TO DURBAN FROM PHOENIX TAXI RANK NO.86 IN PHOENIX PLAZA PICK UP PASSENGERS, LEFT TO PANDORA STREET PICK UP PASSENGERS, LEFT TO PARTHENON PICK UP PASSENGERS, RIGHT TOPHOENIX HIGHWAY PICK UP PASSENGERS, RIGHT TO R102, LEFT TO SIPHOSETHU ROAD, LEFT TO FLANDERS DRIVE, INTO M41, RIGHT INTO BRAMFISHER ROAD, LEFT TO SOLDIERS WAY LEFT TO DENNIS HURLEY STREET, LEFT TO INGCUCE STREET, LEFT TO A B XUMA STREET INTO RANK NO.79 IN DURBAN.
RANK 39 IN DURBAN

THINKS IN DURBAN
FROM BRAMFISHER ROAD LEFT TO GREY STREET LEFT TO PRINCE EDWARD STREET TO RANK NO.39 IN DURBAN AND RETURN TO PHOENIX.
RANK 57 IN DURBAN
FROM JULIUS NYERERE AVENUE RIGHT TO MARKET ROAD RIGHT TO JOHANNES NKOSI STREET TO RANK 57 IN DURBAN AND RETURN TO PHOENIX.

**BANK 250 IN DURBAN** 

FROM BRAMFISHER ROAD INTO DAVID WEBSTER STREET RIGHT TO JULIUS NYERERE AVENUE. RIGHT TO MARKET ROAD TAXI RANKNO 250 AND



LGKZNG08-2021-JUN REGION: ALL

1)	Application Number: APP0129956	2)	Gazette Number: LGKZNG08-2021-JUN	
3)	Applicant: MP MSELEKU ID NO. 0001075338085	4)	Applicant Address: J 292 MDONI ROAD	
	Association: KWA-MASHU TAXI OWNERS ASSOCIATION		KWA-MASHU	
			DURBAN KWA-ZULU NATAL	
			4359	
5)	Existing Licence Holder: VM MSELEKU	6)	Existing Licence Holder Address:	
	ID NO. 5412295215083		J 292 MDOVI ROAD KWAMASHU	
			KWAMASHU	
			KWA-ZULU NATAL 4359	
7)	Type of application: DECEASED TRANSFER	8)	Operating Licence Number: LGKZN1403001302	
9)	Vehicle Type: MINIBUS	10)	1 X 15 (SEATED) + 0 (STANDING)	
11)	Region: GREATER NORTH			
12.1	2206LN2206RK00047573 - KWA-MASHU CAMP TO PINETOWN			
	MALANDELA ROAD, INANDA ROAD, INANDA HIGHWAY, RIGHT INTO THE M19			
	INTO OLD MAIN ROAD (M31), LEFT INTO CROMPTON STREET, RIGHT INTO H	ILL STRI	EET AND PROCEED TO THE TAXI RANK IN HILL STREET.	
12.2	2206LN21004S00047566 - KWA-MASHU TO DURBAN			
	FROM KWAMASHU TAXI RANK, INTO MALANDELA ROAD, INTO INANDA ROAL ALONG THE WESTERN FREEWAY (N3) LEFT INTO BEREA ROAD NORTH, INTO			
	INTO COMMERCIAL LEFT INTO FIELD STREET TO SOLDIER'S WAY TAXI RAN		2.2	
	FROM COMMERCIAL ROAD RIGHT INTO GARDNER STREET, RIGHT INTO PIN	E STRE	ET, TO WESTERN FREEWAY.	
	FROM DURBAN BACK TO KWAMASHU FROM SOLDIER'S WAY TAXI RANK, TO			
	INTO WESTERN FREEWAY (N3), INTO N2, INANDA ROAD OFF-RAMP, INANDA	HIGHW	AY, MALANDELA ROAD.	
12.3	2206LN2206RK00047567 - KWA-MASHU CAMP TO PINETOWN			
	FROM ALONG MALANDELA ROAD, LEFT INTO BHEJANE ROAD, ALONG BHEJANE ROAD, LEFT INTO SIBISI ROAD, RIGHT INTO NYALA ROAD, RIGHT INTO BHUNGEZI ROAD, RIGHT INTO NTUZUMA ACCESS, RIGHT INTO M25 ON-RAMP AND PROCEED TO BESTER'S TAXI RANK. * ALONG MALANDELA ROAD,			
	LEFT INTO BHEJANE ROAD, RIGHT INTO ZULU ROAD, LEFT INTO NTOMBELA ROAD, LEFT INTO MALANDELA ROAD AND PROCEED TO CROSSROADS			
	TAXI RANK.			
	FROM THE RANK AT KWAMASHU STATION ALONG ANY OF THE ROUTES ABINTO N2, RIGHT INTO M19, ALONG THE M19, INTO ST JOHN AVENUE, RIGHT			
	HILL STREET AND PROCEED TO THE TAXI RANK.			
12.4	2206LN22027Q10047570 - KWA-MASHU CAMP TO STANGER			
	FROM APPROVED TAXI RANK IN KWAMASHU TO APPROVED TAXI RANK IN S ALONG MALANDELA ROAD, RIGHT INTO M25 ,LEFT INTO THE N2, ALONG TH			
	INTO IRELAND STREET, RIGHT INTO WICK STREET, RIGHT INTO R102, PROCRETURN.			
12.5	2206LN2206U200047576 - KWA-MASHU CAMP TO VERULAM			
12.0		FROM KWAMASHU STATION, INTO MALANDELA ROAD, INTO HUNSLET ROAD, RIGTHT INTO ABERDARE DRIVE, LEFT INTO PHOENIX HIGHWAY, LEFT		
	INTO R102, ALONG R102, RIGHT INTO WICKS STREET, LEFT INTO IRELAND STREET, RIGHT INTO MOSS STREET, RIGHT INTO WICKS STREET, LEFT			
	INTO R102, ALONG R102, RIGHT INTO NORTHERN DRIVE, RIGHT INTO PHOE ACCESS ROAD, LEFT INTO BHUNGEZI ROAD, LEFT INTO NYALA, RIGHT INTO			
	KWAMASHU STATION.			
12.6		2206LN2206M100047580 - KWA-MASHU CAMP TO POINT		
	FROM KWAMASHU TAXI RANK INTO MALANDELA ROAD, INTO M25 INTO NOF INTO BRICKHILL ROAD, INTO POINT ROAD, DIRECT AND RETURN.	RTH COA	ST ROAD, INTO UMGENI ROAD, LEFT INTO ARGYLE ROAD, RIGHT	
	OUTWARDS			
	FROM POINT ROAD, RIGHT INTO BAYTERRACE ROAD, RIGHT INTO STANGE	R STREE	ET, INTO ARGYLE ROAD, INTO UMGENI ROAD, INTO MALANDELA	
10.7	ROAD, INTO KWAMASHU TAXI RANK.			
12.7	2206LN2206LN00047583 - KWA-MASHU CAMP TO C,B & D ROUTES			
	FROM KWAMASHU B RANK TO KWAMASHU TAXI RANK (UMSUNDUZI ROAD) ROAD, LEFT INTO SIKHINDI ROAD, LEFT INTO GIYA ROAD, RIGHT INTO PHEF			
	RIGHT INTO SIKHINDI ROAD BACK INTO ISIHLABELELO ROAD, VIA UMBANDO	ROAD,		
12.8	TAXI RANK (UMSUNDUZI RANK) AND BACK WITH THE SAME ROUTE TO C, B 2206LN2206LN00047586 - KWA-MASHU TO KWA-MASHU L AND M SECTION	α υ.		
0		= DOAD	DIGHT INTO NIVALA DOAD LEET INTO MIDIIVANE DOAD BIOLIT	
	FROM KWAMASHU TAXI RANK VAIA MALANDELA ROAD, LEFT INTO BHEJANE ROAD, RIGHT INTO NYALA ROAD, LEFT INTO MPUKANE ROAD, RIGHT INTO NYALA ROAD, INTO BUNGEZI RIGHT INTO NTUZUMA ACCESS ROAD, RIGHT INTO M25, INTO BESTER TAXI RANK AND RETURN ALONG THE SAME			
	ROUTE BACK.			
	FROM KWAMASHU TAXI RANK TO BESTER VIA MALANDELA ROAD, INTO BHEJANE ROAD, LEFT INTO SIBISI ROAD, RIGHT INTO NYALA ROAD, RIGHT INTO BUNGEZI ROAD, RIGHT INTO NTUZUMA ACCESS ROAD, TO BESTER RANK AND RETURN SAME ROUTE BACK.			
	FROM KWAMASHU TAXI RANK VIA MALANDELA ROAD, INTO BHEJANE ROAD MBONDWE ROAD, LEFT INTO INGCEBO DRIVE, LEFT INTO IMBONDWE ROAD			
	•			



**REGION: ALL** 

12.9 2206LN2206LN00047587 - KWA-MASHU TO K & J

FROM KWAMASHU TAXI RANK INTO MALANDELA ROAD, RIGHT INTO MKHIWANE ROAD, LEFT INTO MCAKA ROAD, RIGHT INTO MPANGELE ROAD, LEFT INTO PHOTHWE ROAD, LEFT INTO QOPHAMUTHI ROAD, LEFT INTO SAGWACA ROAD, RIGHT INTO NKONJANE ROAD, LEFT INTO MALANDELA ROAD AND RETURN TO THE RANK.

12.10 2206LS21004R00048153 - KWA-MASHU SECTIONS TO DURBAN

2. FROM KWAMASHU SECTIONS C, D& B, K & J & L & M TO DURBAN.

UBUBANE ROAD, RIGHT INTO ISIGWEGWE ROAD, INTO ISIPINGO ROAD, LEFT TO UMANZIMTOTI ROAD, LEFT INTO MALANDELA ROAD, INTO INANDA ROAD INTO INANDA HIGHWAY, RIGHT INTO N2, INTO WESTERN FREEWAY (N3) ALONG WESTERN FREEWAY (N3), LEFT TO BEREA ROAD, OLD DUTCH ROAD, ALICE STREET, RIGHT INTO GREY STREET, LEFT INTO COMMERCIAL, LEFT INTO FIELD STREET TO SOLDIER'S WAY TAXI RANK.

FROM COMMERCIAL ROAD, RIGHT GARDNER STREET, RIGHT INTO PINE STREET INTO WESTERN FREEWAY.

ALTERNATIVELY.

MALANDELA ROAD, M25, N2, INTO WESTERN FREEWAY (N3).

NKONJANE ROAD, LEFT INTO SAGWACA ROAD, RIGHT INTO PHOTHWE ROAD, RIGHT INTO MPANGELE ROAD, LEFT INTO MCAKA ROAD, LEFT INTO MKHIWANE ROAD, RIGHT INTO NYALA ROAD, INTO UNDLONDLO ROAD, RIGHT INTO MALANDELA ROAD, INANDA ROAD, INTO INANDA HIGHWAY,RIGHT INTO NZ INTO WESTERN FREEWAY (N3) LEFT TO BEREA ROAD NORTH, INTO OLD DUTCH ROAD, ALICE STREET, RIGHTINTO GREY STREET, LEFT INTO COMMERCIAL,LEFT INTO FIELD STREET, TO SOLDIER'S WAY TAXI RANK.

ALTERNATIVELY.

FROM COMMERCIAL ROAD, RIGHT INTO GARNER STREET, AND RIGHT INTO PINE STREET TO WESTERN FREEWAY.

MALANDELA ROAD, M25, N2 INTO WESTERN FREEWAY (N3),

BHEJANE ROAD, RIGHT INTO HLOBANE ROAD, LEFT INTO NDLONDLO ROAD, LEFT INTO LUTHULI ROAD, RIGHT INTO ZULU ROAD, LEFT INTO NTOMBELA ROAD, RIGHT INTO MALANDELA ROAD, INTO INANDA ROAD, INTO INANDA HIGHWAY, RIGHT INTO N2 INTO WESTERN FREEWAY (N3) EAST BOUND, ALONG TO WESTERNFREEWAY (N3), LEFT TO BEREA ROAD NORTH, INTO OLD DUTCH ROAD, ALICE STREET, RIGHT INTO GREY STREET, LEFT INTO COMMERCIAL, LEFT INTO FIELD STREET, TO SOLDIER'S WAY TAXI RANK.

ALTERNATIVELY.

FROM COMMERCIAL ROAD, RIGHT INTO GARDNER STREET, RIGHT INTO PINE STREET TO WESTERN FREEWAY.

ALTERNATIVELY.

MALANDELA ROAD, M25, N2, INTO WESTERN FREEWAY (N3).

ALTERNATIVELY.

NYALA ROAD, LEFT INTO PHITHI, INTO MDONI ROAD, NYALA INTO MBONDWE ROAD, RIGHT INTO SIBISI ROAD, INTO MKHWANAZI ROAD, LEFT INTO MLANGENI ROAD, LEFT INTO NTOMBELA ROAD INTO INANDA ROAD, INTO INANDA HIGHWAY, RIGHT INTO N2 INTO WESTERN FREEWAY (N3) EAST BOUND, ALONG TO WESTERN FREEWAY (N3), LEFT TO BERBA ROAD NORTH, INTO OLD DUTCH ROAD, ALICE STREET, RIGHT INTO GREY STREET, LEFT INTO COMMERCIAL, LEFT INTO FIELD STREET, TO SOLDIER'S WAY TAXI RANK.

ALTERNATIVELY.

FROM COMMERCIAL ROAD, RIGHT INTO GARDNER STREET, RIGHT INTO PINE STREET TO WESTERN FREEWAY.

2206UW2206UW00049427 - CONDITIONS: 12.11

- 1. PASSENGERS MAY BE PICKED UP AND /OR SET DOWN ONLY AT DESIGNATED TAXI RANKS OR TAXI STOPS, WHICH SHALL EXCLUDE BUS STOPS. 2. ENTRY OR RANKING ON PRIVATE PROPERTY IS NOT PERMITED WITHOUT THE WRITTEN PERMISSION OF THE LANDLORD, A COPY OF WHICH MUST BE SUPPLIED TO THE BOARD.

- BE SUPPLIED TO THE BOARD.

  3. WITHOUT HAVING ENTERED INTO AN AGREEMENT WITH OTHER OPERATORS ON A COMMON ROUTE AS CONTEMPLATED BY SECTION 88(2)(B) OF ACT 22 OF 2000, THE PICKING UP OR SETTING DOWN OF PASSENGERS ON SUCH ROUTE IS NOT PERMITTED. A COPY OF SUCH AGREEMENT MUST BE SUPPLIED TO THE BOARD.

  4. A RANKS, WHETHER ON-STREET OR OFF-STREET, ONLY THE TAXIS THAT CAN BE ACCOMODATED IN THE DEMARCATED AREA MAY OCCUPY THE RANK, EXCESS VEHICLES MUST HOLD ELSEWHERE.

  5. RANK PERMITS OR LETTERS OF AUTHORITY MUST BE PRODUCED IN RESPECT OF ALL RANKS IN MUNICIPAL AREA, IN PARTICULAR MAJOR TOWNS AND CITIES AND IN PARTICULAR INTER-PROVINCIAL DESTINATIONS.

  6. THE ALLOCATION OF ANY ROUTE OR PORTION OF A ROUTE IS SUBJECT TO THE CONDITION THAT IT HAS BEEN APPROVED AND ALLOCATED IN GOOD FAITH AND THAT SUCH ROUTE WILL BE INVALID SHOULD IT TRANSPIRE THAT THE ROUTE OR PORTION THEREOF WILL, OR HAS CAUSED CONFLICT DUE TO IT HAVING BEEN APPROVED BASED ON INCORRECT OR FALSE INFORMATION SUPPLIED TO THE BOARD OR AS A RESULT OF AN ERRORS. IN SUCH INSTANCE THE OPERATING LICENCE MUST BE RETURNED TO THE BOARD FOR CORRECTION.

  7. THE VEHICLE MUST BE COVERED BY MOTOR VEHICLE INSURANCE AS WELL AS PERSONAL LIBBILITY INSURANCE.

7. THE VEHICLE MUST BE COVERED BY MOTOR VEHICLE INSURANCE AS WELL AS PERSONAL LIABILITY INSURANCE



LGKZNG08-2021-JUN **REGION: ALL** 

1) Application Number: APP0129961

Applicant: LM MBUYAZI 3) ID NO 5904190679082

Association: NTUZUMA TAXI ASSOCIATION

Existing Licence Holder: NOT APPLICABLE 5) **ID NO. NOT APPLICABLE** 

Type of application: NEW OPERATING LICENCE 7)

Vehicle Type: MINIBUS TAXI 9)

Region: GREATER NORTH 11)

Gazette Number: LGKZNG08-2021-JUN

Applicant Address: 4) NO 10 SUNNY CIRCLE SUNNINGDALE 4051

**Existing Licence Holder Address:** NOT APPLICABLE 6)

Operating Licence Number: LGKZN1403000420 8)

1 X 9-16 (SEATED) + 0 (STANDING) 10)

12.1 2206MY2206SA00049298 - NTUZUMA TO PHOENIX (UMHLANGA)

FROM THE STARTING POINT (ITHENDELE DRIVE TAXI RANK)NEAR KWANOZAZA SHOPPING CENTRE ALONG ANY OF THE INNER CIRCLE ROUTES 1 TO 4 WITHIN NTUZUMA TOWNSHIP ALONG ITHENDELE DRIVE LEFT INTO NTUZUMA ACCESS ROAD INTO INDUSTRIAL PARK ROAD LEFT INTO PHOENIX HIGHWAY RIGHT INTO INTO M41 LEFT INTO UMHLANGA ROCKS DRIVE INTO LIGHTHOUSE ROAD LEFT INTO TANAGER WAY RIGHT INTO LAGOON DRIVE RIGHT INTO LIGHT HOUSE ROAD LEFT INTO AND NAMP TO THE M4 RIGHT INTO ARGYLE ROAD LEFT INTO UMGENI ROAD LAFT INTO UMGENI ROAD AND PROCEED TO THE RANK (S) AS PER ANY OF THE ROUTES (1.1 TO 1.5) ALTERNATIVE ROUTE ALONG THE M25 LEFT INTO THE N2 RIGHT INTO THE M41 AND PROCEED AS PER THE ABOVE ROUTE.

2)

12.2 2206S92206MY00049300 - KWAMASHU TO NTUZUMA

FROM KWAMASHU MAIN TAXI RANK ON MALANDELA ROAD, INTO BHEJANE ROAD, LEFT INTO NYALA ROAD, INTO ITHENDELE DRIVE AND PROCEED TO THE INNER CIRCLE ROUTES WITHIN NTUZUMA AND TO THE RANK ON ITHENDELE DRIVE NEAR BHEKUZULU DRIVE.

TO THE INNER CIRCLE ROUTES WITHIN NTUZUMA AND TO THE RANK ON ITHENDELE DRIVE NEAR BHEKUZULU DRIVE.

6.1.1 ALTERNATIVE ROUTE
FROM KWAMASHU MAIN TAXI RANK ON MALANDELA ROAD, INTO BHEJANE ROAD, LEFT INTO NYALA ROAD, INTO UNDIYAZANA GROVE, INTO
INGCEBO DRIVE, RIGHT INTO IBHUCU DRIVE, RIGHT INTO UMBHALANE, RIGHT INTO IHOBHE AVENUE, LEFT INTO ITHENDELE DRIVE AND PROCEED
TO THE INNER CIRCLE ROUTES WITHIN NTUZUMA TAKE-OUT AND TO THE END POINT ON ITHENDELE DRIVE NEAR BHEKUZULU DROVE.
6.2. BESTER'S TAXI RANK TO NTUZUMA
FROM BESTER'S TAXI RANK, LEFT INTO NTUZUMA ACCESS ROAD, RIGHT INTO ITHENDELE DRIVE AND PROCEED TO ANY OF THE INNER CIRCLE
ROUTE(S) 1 TO 4 ABOVE, AND TO THE END POINT ON ITHENDELE DRIVE AND BHEKUZULU DRIVE TAXI RANK.
6.3. KWAMASHU CROSSROADS TO NTUZUMA
FROM KWAMASHU CROSSROADS TAXI RANK, LEFT INTO MALANDELA ROAD, LEFT INTO KWAMASHU HIGHWAY (M25), LEFT INTO NTUZUMA ACCESS
ROAD, RIGHT INTO ITHENDELE DRIVE AND PROCEED TO ANY OF THE INNER CIRCLE ROUTE(S) 1 TO 4 ABOVE, UNTIL THE END POINT ON ITHENDELE
NEAR BHEKUZULU DRIVE TAXI RANK.

NEAR BHEKUZULU DRIVE TAXI RANK.

12.3

2206MY21004R00049295 - NTUZUMA TO DURBAN FROM ITHENDELE DRIVE TAXI RANK NEAR KWANOZAZA SHOPPING CENTRE ALONG ANY OF ROUTES (S) 1 TO 4 ABOVE INTO NTUZUMA ACESS ROAD RIGHT INTO KWAMASHU HIGHWAY (M25) INTO NORTH COAST ROAD INTO UMGENI ROAD (PROCEED TO SOLDIER'S WAY AND TO SOLDIER'S WAY TAXI RANK OR RIGHT INTO LEOPOLD STREET RIGHT INTO WARWICK AVENUE INTO CENTENARY ROAD AND PROCEED TO CENTENARY ROAD TAXI RANK.

FROM ITHENDELE DRIVE TAXI RANK NEAR KWANOZAZA SHOPPING CENTRE ALONG ANY OF THE INNER CIRCLE ROUTES WITHIN NTUZUMA AS PER ROUTES 1 TO 4 ABOVE INTO KWAMASHU HIGHWAY(M25) RIGHT INTO THE N2 LEFT INTO INANDA ROAD (M21) INTO SEA COW LAKE ROAD RIGHT INTO NORTH COAST ROAD AND PROCEED TO THE END POINTS AS IN 1.1 ABOVE.

FROM THE STATING POINT IN 1.1 ABOVE INTO KWAMASHU HIGHWAY (M25 RIGHT INTO THE N2 LEFT INTO INANDA ROAD (M21) OFF RAMP LEFT INTO UMGENI ROAD (M19) ALONG UMGENI ROAD AND PROCEED TO THE END POINTS AS IN 1.1

FROM THE STARTING POINT IN 1.1 ABOVE INTO KWAMASHU HIGHWAY RIGHT INTO THE N2 ALONG THE N2 LEFT INTO THE N3 ALONG THE N3 INTO OLD DUTCH ROAD (LEFT INTO CENTENARY ROAD AND PROCEED TO CENTENARY ROAD TAXI RANK OR INTO ALICE STREET RIGHT INTO SOLDIER'S WAY AND PROCEED TO SOLDIER'S WAY TAXI RANK.

FROM THE STARTING POINT IN 1.1 ABOVE INTO KWAMASHU HIGHWAY (M25) INTO NORTH COAST ROAD INTO UMGENI ROAD LEFT INTO ARGYLE ROAD RIGHT INTO BRICKHILL ROAD INTO POINT ROAD RIGHT INTO BAY TERRACE RIGHT INTO STANGER STREET LEFT INTO ORDNANCE ROAD LEFT INTO SOLDIER'S WAY RIGHT INTO QUEEN STREET RIGHT INTO FIELD STREET AND PROCEED TO SOLDIER'S WAY TAXI RANK OR INTO LEOPOLD STREET RIGHT INTO WARWICK AVENUE INTO CENTENARY ROAD AND PROCEED TO CENTENARY ROAD TAXI RANK.

12.4 2206MY2206RK00049296 - NTUZUMA TO PINETOWN

FROM THE STARTING POINT ON ITHENDELE DRIVE NEAR KWANOZAZA SHOPPING CENTRE ALONG ANY OF THE INNER CIRCLE ROUTES 1 TO 4 WITHIN NTUZUMA TOWNSHIP ALONG ITHENDELE DRIVE LEFT INTO NTUZUMA ACCEDD ROAD RIGHT INTO KWAMASHU HIGHWAY (M25) TURN RIGHT INTO HE N2 ALONG THE N2 LEFT INTO INANDA ROAD (M21) OFF RAMP RIGHT INTO UMGENI ROAD (M19) INTO ST JOHNS AVENUE RIGHT INTO OLD MAIN ROAD LEFT INTO MOODIE STREET RIGHT INTO HILL STREET AND PROCEED TO THE END POINT ON HILL STREET.

FROM THE STARTING POINT ABOVE ALONG THE ROUTES INDICATED ABOVE RIGHT INTO THE N2 ALONG THE N2 INTO THE N3 INTO THE M13 RIGHT INTO OLD MAIN ROAD RIGHT INTO MOODIE STREET RIGHT INTO HILL STREET AND PROCEED TO THE END POINT ON HILL STREET.

AND
FROM THE STARTING POINT ABOVE ALONG THE ROUTES INDICATED ABOVE RIGHT INTO UMGENI ROAD (M19) ALONG THE M19 RIGHT INTO OTTO
VOLEK ROAD LEFT INTO SHEPSTONE ROAD LEFT INTO REGENT STREET RIGHT INTO CHELSEA AVENUE LEFT INTO CHELSEA AVENUE LEFT INTO
ESCOM ROAD RIGHT INTO OLD MAIN ROAD RIGHT INTO TRAFFORD ROAD LEFT INTO HILLCLIMB ROAD LEFT INTO KYALAMI ROAD INTO CIRCUIT ROAD
LEFT INTO MALCOLM ROAD LEFT INTO ALBERT ROAD LEFT INTO ALEXANDER ROAD LEFT INTO OLD MAIN ROAD RIGHT INTO MOODIE STREET RIGHT
INTO MILL STREET AND PROCEST TO THE TAY I RANG ON HILL STREET. NTO HILL STREET AND PROCEED TO THE TAXI RANK ON HILL STREET

12.5 2206MY2206U200049297 - NTUZUMA TO VERULAM

FROM THE STARTING POINT (ITHENDELE DRIVE TAXI RANK) NEAR KWANOZAZA SHOPPING CENTRE ALONG ANY OF THE INNER CIRCLE ROUTES WITHIN NTUZUMA TOWNSHIP ALONG ITHENDELE DRIVE LEFT INTO NTUZUMA ACCESS ROAD RIGHT INTO KWAMASHU HIGHWAY (M25) ALONG THE M25 LEFT INTO RIO2 PASS WHITE HOUSE SHOPPING CENTRE ALONG R102 RIGHT INTO WICK STREET LEFT INTO IRELAND STREET AND PROCEED TO AN APPROVED TAXI RANK ON IRELAND STREET.

ALTERNATIVE ROUTE

ALTERNATIVE HOUTE
ALONG THE SAME ROUTE ABOVE INTO NTUZUMA ACCESS ROAD INTO INDUSTRIAL PARK ROAD LEFT INTO PHOENIX HIGHWAY LEFT INTO R102 AND PROCEED TO VERULAM AS PER THE ABOVE ROUTE.

RESTRICTION: NO PICKING UP OF PASSENGERS ON PHOENIX HIGHWAY



**REGION: ALL** 

## 12.6 21004R2206MY00049299 - DURBAN TO NTUZUMA

FROM SOLDIER'S WAY TAXI RANK RIGHT INTO FIELD STREET INTO ALBERT STREET INTO UMGENI ROAD INTO NORTH COAST ROAD INTO KWAMASHU HIGHWAY (M25) LEFT INTO NTUZUMA ACCESS ROAD ALONG NTUZUMA ACCESS ROAD RIGHT INTO ITHENDELE DRIVE AND PROCEED TO NTUZUMA ALONG ANY OF THE INNER CIRLE ROUTES WITHIN NTUZUMA.

FROM CENTENARY ROAD TAXI RANK RIGHT INTO MARKET ROAD LEFT INTO ALICE STREET LEFT INTO ALBERT STREET INTO UMGENI ROAD INTO NORTH COAST ROAD INTO KWAMASHU HIGHWAY (M25) AND PROCEED TO THE END POINT ALONG ROUTES IN 5.1 ABOVE.

FROM SOLDIER'S WAY TAXI RANK RIGHT INTO FIELD STREET LEFT INTO LEOPOLD STREET INTO CANONGATE ROAD OR FROM CENTENARY ROAD TAXI RANK RIGHT INTO MARKET ROAD RIGHT INTO LEOPOLD STREET INTO CANONGATE ROAD INTO THE WESTERN FREEWAY (N3) INTO THE N2 LEFT INTO KWAMASHU HIGHWAY (M25) AND PROCEED TO THE END POINT ALONG ROUTES IN 5.1 ABOVE.

## 12.7 2206MY220B8S00201401 - NTUZUMA TO BRIDGE CITY

FROM NTUZUMA TAXI RANK THEN ITHENDELE DRIVE TAXI RANK NEAR ENGINE GARAGE ALONG NTUZUMA INNER CIRCLE AND NTUZUMA ACCESS ROAD PICK AND DROP AND RETURN NTUZUMA ACCESS TO BRIDGE CITY BOULEYARD TURN RIGHT TO IQOLA ROAD STRAIGHT UP TO BRIDGE CITY RANK

ALTERNATIVE ROUTE TURN RIGHT ISIMBA AVENUE, TURN LEFT UFUDU,TURN RIGHT TO NOGWAJA STREET TURN LEFT IBULULU AVENUE TURN RIGHT IMVUMI CRESCENT TURN RIGHT AT THE ROBOT TO BHEJANE STREET, TURN RIGHT INGWE LANE, TURN RIGHT INGWE LANE, IMBABALA LANE TURN RIGHT UNOGWAJA STREET DOWN TO BRIDGE CITY PARKING TURN RIGHT INKUNZANA ROAD TURN RIGHT INDLANZI LANE PICK AND RETURN ALONG THE SAME ROUTE.



LGKZNG08-2021-JUN **REGION: ALL** 

1) Application Number: APP0129962

Applicant: FJ NGCOBO 3) ID NO. 5406155892080

Association: MKHONDENI TAXI OWNERS ASSOCIATION

**Existing Licence Holder:** NOT APPLICABLE **ID NO.** NOT APPLICABLE 5)

Type of application: NEW OPERATING LICENCE 7)

Vehicle Type: MINIBUS 9)

Region: UMGUNGUNDLOVU 11)

Gazette Number: LGKZNG08-2021-JUN 2)

**Applicant Address:** 4) 7 DA GAMA PLACE THE GRANGE PIETERMARITZBURG 3201

Existing Licence Holder Address: NOT APPLICABLE 6)

8) Operating Licence Number: LGKZN0403001147

1 X 13 (SEATED) + 0 (STANDING) 10)

12.1 22068T22068T00049164 - LINCOLN MEADE TO FREEDOM SQUARE PIETERMARITZBURG

INBOUND

INSOUND:
FROM ORIGIN AT LINCOLN MEADE TERMINUS AT CORNER GRIMTHORP AND STAMFORD ROADS ALONG STAMFORD ROAD INTO MCPHRSON ROAD
INTO DUNSBY ROAD INTO GRIMTHORPE ROAD LEFT INTO MURRAY ROAD INTO HESKETH DRIVE LEFT INTO NEW ENGLAND ROAD RIGHT INTO
SURREY ROAD, INTO BOSCHOFF STREET INTO LONGMARKET STREET LEFT INTO RETIEF STREET LEFT INTO CHURCH STREET LEFT INTO OLD
MARKET ROAD TO MARKET ROAD TO FREEDOM SQUARE TERMINUS. OUTBOUND: FROM FREEDOM SQUARE TERMINUS RIGHT INTO LONGMARKET
STREET, LEFT INTO BOSCHOFF STREET AND FOLLOW SAME ROUTE AS INBOUND ROUTE TO POINT OF ORIGIN AT LINCOLN MEADE TERMINUS.

12.2 22068T22068T00049165 - MKHONDENI TO FREEDOM SQUARE PIETERMARITZBURG

INBOUND: FROM ORIGIN AT MKHONDENI TERMINUS AT CORNER OF SHORTS RETREAT AND LESTER BROWN ROADS INTO SHORTS RETREATS ROAD LEFT INTO PORTLAND ROAD, LEFT INTO CB DOWNS ROAD RIGHT INTO MARKET ROAD INTO N3 LEFT INTO DURBAN ROAD, INTO COMMERCIAL ROAD, RIGHTINTO LONGMARKET STREET, LEFT INTO RETEIF STREET, LEFT INTO CHURCH STREET, LEFT INTO OLD MARKET STREET TO FREEDOM SQUARE TERMINUS.

ALTERNATIVE INBOUND: SAME AS ABOVE TO N3, TO CHURCH STREET GREYTOWN ROAD OFF RAMPLEFT INTO CHURCH STREET LEFT INTO OLD MARKET STREET TO FREEDOM SQUARE TERMINUS.

OUTBOUND: FROM FREEDOM SQUARE TERMINUS INTO ARCHBELL STREET, LEFT INTOLOOP STREET, RIGHT INTO COMMERCIAL STREET, INTO DURBAN ROAD, LEFT INTO BLACKBURROW ROAD RIGHT INTO HESKETH DRIVE, RIGHT INTO FOXON ROAD, LEFT INTO VARLEY ROAD, RIGHT INTO MURRAY ROAD, LEFT INTO CB DOWNES ROAD, RIGHT INTO PORTLAND ROAD, RIGHT INTO SHORTS RETREATS ROAD TO MKHONDENI TERMINUS AT CORNER SHORTS RETREAT AND LESTER BROWN ROADS.

12.3 22068T20018300049166 - LYNFIELD PARK TO FREEDOM SQUARE PIETERMARITZBURG

INBOUND:
FROM LYNFIELD PARK TERMINUS INTO OLD MAIN ROAD, INTO CB DOWNES ROAD LEFT INTO MARKET STREET LEFT INTO N3 DURBAN ROAD INTO
COMMERCIAL ROAD LEFT INTO LONGMARKET STREET, LEFT INTO RETIEF STREET LEFT INTO CHURCH STREET LEFT INTO OLD MARKET STREET TO
TERMINUS AT FREEDOM SQUARE.
FREEDOM SQUARE INTO ARCHBELL STREET, RIGHT INTO LOOP STREET, LEFT INTO COMMERCIAL ROAD, INTO DURBAN ROAD, INTO N3, LEFT INTO
MARKET STREET, RIGHT INTO CB DOWNES ROAD INTO OLD MAIN ROAD TO TERMINUS AT LYNFIELD PARK.



REGION: ALL

1)	Application Number: APP0129963	2)	Gazette Number: LGKZNG08-2021-JUN
3)	<b>Applicant:</b> PC NGCONGO <b>ID NO.</b> 5707315442082	4)	Applicant Address: 4851 WESTMENT
	Association: BHEKITHEMBA TAXI ASSOCIATION		19 HOLLY CRESENT ISIPINGO
			KWA-ZULU NATAL
-	Evieting License Holdey, NOT APPLICABLE	•	4133
5)	Existing Licence Holder: NOT APPLICABLE ID NO. NOT APPLICABLE	6)	Existing Licence Holder Address: NOT APPLICABLE
7)	Type of application: NEW OPERATING LICENCE	8)	Operating Licence Number: LGKZN1203000653
9)	Vehicle Type: MINIBUS	10)	1 X 15 (SEATED) + 0 (STANDING)
11)	Region: NINGIZMU 2		
12.1	2206PX2209WC00049169 - SECTION CC TO ISIPINGO / PROSPECTON FROM CC SECTION TAXI RANK INTO SOUTH SPINAL ROAD, LEFT INTO 21 ALONG UMBUMBULU ROAD (M 35) AND PROCEED TO ISIPINGO OR PROSI IN REVERSE.		
12.2	2206PY238V1A00049170 - UMLAZI SECTIONAA TO ISIPINGO / PROSPECTON FROM AA SECTION TAXI RANK INTO DINIZULU GROOVE, RIGHT INTO BHUBESI LANE, RIGHT INTO DINGANE AVENUE, RIGHT INTO NGWENYA GROOV LEFT INTO BOYI SIMELANE AVENUE, LEFT INTO MPONGELE LANE AND PROCEED TO SIMELANE DRIVE. ENTER SOUTH SPINAL ROAD, LEFT INTO 210. LEFT INTO 2103 TO MR 60 AND LEFT INTO UMBUMBULU ROAD (M 35) AND PROCEED AS PER ROUTE NO 1.		
12.3	2206QF2209WC00049171 - UMLAZI SECTIONAA TO ISIPINGO FROM M 35, LEFT INTO OLD MAIN ROAD, LEFT INTO ALEXANDRA AVENUE, RIGHT INTO THOMAS AVENUE AND PROCEED TO ISIPINGO TAXI RANK C AND RETURN ALONG THE SAME ROUTE IN REVERSE.		
12.4	2206QB2209WC00049173 - UMLAZI SECTIONZ TO PROSPECTON TO PROSPECTON PROCEED FROM M 35, LEFT INTO OLD MAIN ROAD, RIGHT INTO JEFFELS ROAD, INTO JOINER ROAD AND PROCEED INTO PROSPECTON ROAD RIGHT INTO AVENUE EAST, RETURN AND TURN RIGHT INTO PROSPECTON ROAD AND PROCEED, LEFT INTO WILCOX ROAD, INTO JEFFELS ROAD AND PROCEED INTO OLD MAIN ROAD AND PROCEED TO UMLAZI AS PER THE FORWARD ROUTE IN REVERSE.		
12.5	238V1A238TB900049176 - M35 TO PROSPECTON ROAD FROM M35, LEFT INTO OLD MAIN ROAD, RIGHT INTO JEFFELS ROAD, INTO JOINER ROAD AND PROCEED INTO PROSPECTON ROAD, RIGHT INTO AVENUE EAST, RETURN AND TURN RIGHT INTO PROSPECTON ROAD AND PROCEED, INTO OLD MAIN ROAD AND PROCEED TO UMLAZI AS PER THE FORWARD ROUTE IN REVERSE.		
12.6	2206QB2209WC00049174 - UMLAZI SECTIONZ TO DURBAN.		
	FROM ABOVE SECTIONS AND GOES TO M35 WITH THE FOLLOWING ROUTES 2103 AND M.R 60 TURN LEFT PF OLD MAIN ROAD ENTERED TO JEFFELS ROAD CONTINUE TO WILCOX ROAD TURN RIGHT OF PROSPECTION ROAD TURN LEFT OF N2 CONTINUE TO M4 (INKOSI ALBERT LUTHULI), GOES LEFT OF MOORE ROAD TURN RIGHT OF WARWICK AVENUE GOES TO THE RANK AT CITY MARKET ENTER WITH RIGHT OF WEST STREET ALIGHT ONLY, TURN WITH LEFT OF FIELD STREET ENTER WITH RIGHT OF VICTORIA STREET ENTER TO QUEEN STREET AT THE RANK (RANK 104).		
	TO QUEEN STREET TAXI RANK, RIGHT OF ALBERT STREET, LEFT OF LEC UMBILO ROAD / SARMA ROAD, EDWIN SWALES, RIGHT OF SOUTH COAST WITH THE ABOVE ROUTE WHICH GOES TO UMLAZI.	ROAD, LE	FT OF HIMALAYAS ROARD, RIGHT OF M14 INTO N2 CONTINUE
	IN M4 (INKOSI ALBERT LUTHULI) TURN RIGHT OF WEST STREET, TURN LE RIGHT WITHQUEEN STRET AND GO TO RANK AT QUEEN STREET OR GOE OF PINE STREET, WE TURN TO LEFT CONTINUE WITH DEVIS LANE IN THE	S TO QUE	SSELS STREET, FURN RIGHT TO VICTORIA STREET, AND TURN EN STREET AND TURN LEFT OF GREY STREET AND TURN RIGHT
	FROM QUEEN STREET TAXI RANK TURN LEFT OF GREY STREET CONTINI AND CONTINUED TO N2 AND TURN LEFT TO PROSPECTION OFF RAMP EN WILCOX ROAD, AND JOIN JEFFELS ROAD ENTER TO OLD MAIN ROAD,		
	AND TURN RIGHT OF UMBUMBULULU ROAD (M35) AND GOES TO UMLAZI. SAVILLE STREET TURN RIGHT OF BROAD STREET AND WE RETURN BACI		

12.6



22068T22065P10049315 - FREDVILLE INCHANGA TO HAMMARSDALE

# GAZETTE LGKZNG08-2021-JUN

**REGION: ALL** 

1) Application Number: APP0129966 Gazette Number: LGKZNG08-2021-JUN 2) Applicant: ZJ MZAMA Applicant Address: 3) 4) P.O. BOX16 INCHANGA ID NO. 7212190303085 Association: FREDVILLE TAXI OWNERS ASSOCIATION 3670 Existing Licence Holder: ME NZAMA **Existing Licence Holder Address:** 5) 6) ID NO. 7210135502084 P O BOX 63 INCHANGA 3670 Type of application: DECEASED TRANSFER Operating Licence Number: LGKZN1503000068 7) 8) Vehicle Type: MINIBUS 1 X 15 (SEATED) + 0 (STANDING) 10) 9) Region: DURBAN WEST 11) 22068T22068T00049313 - FREDVILLE INCHANGA TO CATO RIDGE ABATTOIR FROM FREDVILLE TAXI RANK TURN RIGHT INTO P1-3/ R103 TURN RIGHT INTO P423/ EDDIE HAGAN DRIVE TOWARD CATO RIDGE ABATTOIR AND RANK AT THE ABATTOIR, 12.1 RETURN ALONG THE SAME ROUTE TO FREDVILLE IN REVERSE. 12.2 22068T22068T00049314 - FREDVILLE INCHANGA TO PIETERMARITZBURG FROM FREDVILLE TAXI RANK, TURN RIGHT INTO P1-3 / R103 PASS RADNOR CALTEX FILLING STATION, CATO RIDGE DROPPING PASSENGERS, RIGHT INTO N3, RIGHT INTO P418, RIGHT INTO P1-3, TURN AROUND AT CAMPERDOWN MAGISTRATE COURT PROCEED ALONG P1, REJOIN N3 AT UMLAAS ROAD TOWARDS PIETERMARITZBURG. FROM THE N3 TURN LEFT INTO OLD GREYTOWN ROAD/CHURCH STREET, RIGHT INTO EAST STREET, LEFT INTO PIETERMARITZ STREET, RIGHT INTO PINE STREET, RIGHT INTO BERG STREET AND PROCEED TO THE TAXI RANK AT CORNER OF BERG AND RETURN STREET AND RETURN INTO AND ALONG BERG STREET, RIGHT INTO EAST STREET, LEFT INTO OLD GREYTOWN ROAD, RIGHT INTO ON RAMP NTO AND ALONG THE N3 TOWARDS CAMPERDOWN AND FOLLOW THE FORWARD ROUTE IN REVERSE TO FREDVILLE 22068T2206NE10049316 - FREDVILLE INCHANGA TO HILLCREST 12.3 4.1.FROM FREDVILLE TAXI RANK, TURN RIGHT INTO P1-3M, LEFT INTO P245, LEFT INTO N3, LEFT INTO M13, LEFT INTO KASSIER ROAD DROPPING PASSENGERS, RIGHT INTO OLD MAIN ROAD (R103) TOWARDS HILLCREST, LEFT INTO INANDA ROAD (M33), RIGHT INTO HILLCREST TAXI RANK AND RETURN ALONG THE SAME ROUTE TO FREDVILLE IN REVERSE. 4.2 FROM FREDVILLE TAXI RANK, TURN LEFT INTO P1-3 PROCEED ALONG P1-3/ R103 TOWARDS HILLCREST PASS DRUMMOND, BOTHA'S HILL DROPPING PASSENGERS LEFT INTO INANDA ROAD, RIGHT INTO HILLCREST TAXI RANK AND RETURN ALONG THE SAME ROUTE TO FREDVILLE IN REVERSE 12.4 22068T2206RK10049317 - FREDVILLE INCHANGA TO PINETOWN FROM FREDVILLE TAXI RANK, TURN RIGHT INTO P1-3, TURN LEFT INTO P245, LEFT INTO N3, LEFT INTO M13, PASS EMBERTON GILLITS, MAYTIME STORES, KLOOF DROPPING PASSENGERS PASS FIELDS HILL LEFT INTO OLD MAIN ROAD, RIGHT INTO ANDERSON ROAD INTO ANDERSON ROAD TAXI RANK AND RETURN ALONG THE SAME ROUTE TO FREDVILLE IN REVERSE. 12.5 22068T21004R10049318 - FREDVILLE INCHANGA TO DURBAN FROM FREDVILLE TAXI RANK, TURN RIGHT INTO P1-3, TURN LEFT INTO P 245 LEFT INTO N3 AND PROCEED ALONG N3 TOWARDS DURBAN, PASS MARIANHILL TOLL PLAZA, LEFT INTO BEREA ROAD NORTH, DROPPING PASSENGERS, BECOMING OLD DUTCH ROAD, RIGHT INTO MARKET ROAD RIGHT INTO SERVICE ROAD BEHIND ENGLISH MARKET, JOIN UNIVERSITY AVENUE, RIGHT INTO LANCERS ROAD, LEFT INTO WILLS ROAD AND RANK AT APPROVED RANKS FOR WHICH RANK PERMITS HAVE BEEN ISSUED (500/289, 600/609) AND RETURN FROM WILLS ROAD, LEFT INTO LANCERS ROAD, LEFT INTO WARWICK AVENUE, LEFT INTO CANONGATE ROAD, RIGHT TO JOIN N3 AND DRIVE BACK AS PER THE FORWARD ROUTE IN

FROM FREDVILLE TAXI RANK, TURN RIGHT INTO P1-3, TURN LEFT INTO P245, TURN RIGHT INTO P385, PROCEED ALONG P385 TOWARDS HAMMARSDALE, TURN LEFT INTO KELLY ROAD AND RANK OUTSIDE BEE GEE AND RETURN ALONG THE SAME ROUTE TO FREDVILLE IN REVERSE.



**REGION: ALL** 

LGKZNG08-2021-JUN

1) Application Number: APP0129970

> Applicant: ☐ SE BHENGU TOURS ID NO. 2021/308295/07

Association: NEWTOWN ABC TRANS MINIBUS OWNERS ASS.

Existing Licence Holder: SJ BHENGU 5) ID NO. 7507255910082

Type of application: NORMAL TRANSFER 7)

Vehicle Type: MINIBUS 9)

3)

11)

Region: GREATER NORTH

Gazette Number: LGKZNG08-2021-JUN 2)

**Applicant Address:** 4) A2697 HLOKOHLOKO ROAD INANDA 4310

**Existing Licence Holder Address:** 6) A2692 HLOKOHLOKO DRIVE INANDA NEWTOW 4309

Operating Licence Number: LGKZN1403002115 8)

1 X 15 (SEATED) + 0 (STANDING) 10)

12.1 2206MU2206MY00181482 - NEWTOWN A TO NTUZUMA FROM A TAXI RANK CORNER OF KING BHEKUZULU ROAD NEWTOWN A LEFT INTO ITHENDELE DRIVE LEFT INTO NTUZUMA ACCESS RIGHT TO RAILWAY ROAD AND PROCEED TO BRIDGE CITY INTERMODAL FACILITY.

12.2 2206UG2206S900049225 - BESTER TO KWA-MASHU

FROM ANY OF THE ABOVE ROUTES TO THE FOLLWING DESTINATIONS BESTER'S TAXI RANK.

FROM ANY OF THE INNER CIRCLE ROUTES ABOVE, INTO KING BHEKUZULU ROAD, ALONG KING BHEKUZULU ROAD, LEFT INTO ITHENDELE DRIVE, LEFT INTO NTUZUMA ACCESS ROAD, RIGHT INTO THE ON-RAMP TO THE M25, RIGHT INTO BESTER'S TAXI RANK AND RETURN ALONG THE SAME ROUTE IN REVERSE.

FROM ANY OF THE INNER CIRCLE ROUTES ABOVE INTO M25, RIGHT PROCEEDING ALONG M25 ON-RAMP, INTO M25, LEFT INTO MALANDELA ROAD OFF-RAMP, RIGHT INTO MALANDELA ROAD, AND PROCEED TURNING RIGHT INTO KWAMASHU CROSSROADS TAXI RANK AND RETURN ALONG THE SAME ROUTE IN REVERSE

2.3.KWAMASHU STATION

FROM ANY OF THE INNER CIRCLE ROUTES ABOVE INTO ITHENDELE ROAD INTO:

2.3.1NYALA ROAD, PROCEED ALONG NYALA ROAD, RIGHT INTO BHEJANE ROAD AND PROCEED TO KWAMASHU TAXI RANK AND RETURN ALONG THE SAME ROUTE IN REVERSE.

2.3.2. NYALA ROAD, LEFT INTO SIBISI ROAD, RIGHT INTO BHEJANE ROAD AND PROCEED TO KWAMASHU TAXI RANK AND RETURN ALONG THE SAME ROUTE IN REVERSE.

12.3 21004R2206OA00049229 - DURBAN METRO TO INANDA

5.1.SOLDIER'S WAY TAXI BANK

SOLDIER'S WAY TAXI RANK, INTO FIELD STREET, INTO ALBERT STREET, INTO UMGENI ROAD, ACROSS CONNAUGHT BRIDGE, INTO NORTH COAST ROAD; ONTO THE M25, INTO NTUZUMA ACCESS ROAD OFF-RAMP, LEFT INTO NTUZUMA ACCESS ROAD AND PROCEED ALONG ANY OF THE INNER CIRCLE ROUTES IN REVERSE.

5.2. SOLDIER'S WAY TAXI RANK

FROM SOLDIERS WAY TAXI RANK, INTO FIELD STREET, LEFT INTO LEOPOLD STREET, INTO CANONGATE ROAD, INTO THE WESTERN FREEWAY (N3), ONTO THE N2, ALONG THE KWAMASHU HIGHWAY (M25), INTO NTUZUMA ACCESS ROAD OFF-RAMP, LEFT INTO NTUZUMA ACCESS ROAD AND PROCEED ALONG ANY OF THE INNER CIRCLE ROUTES IN REVERSE

5.3. CENTENARY ROAD TAXI RANK

FROM CENTENARY ROAD TAXI RANK, INTO MARKET ROAD, LEFT INTO ALICE STREET, LEFT INTO ALBERT STREET, INTO UMGENI ROAD, INTO NORTH COAST ROAD, INTO THE M25, INTO NTUZUMA ACCESS ROAD AND PROCEED ALONG ANY OF THE INNER CIRCLE ROUTES IN REVERSE.

5.4. CENTENARY ROAD TAXI RANK

FROM CENTENARY TAXI RANK, INTO MARKET ROAD, RIGHT INTO LEOPOLD STREET, INTO CANONGATE ROAD, INTO THE WESTERN FREEWAY (N3), INTO THE N2, ALONG THE N2, INTO KWAMASHU HIGHWAY (M25), INTO NTUZUMA ACCESS ROAD OFF-RAMP, LEFT INTO NTUZUMA ACCESS ROAD AND PROCEED ALONG ANY OF THE INNER ROUTES IN REVERSE.

12.4 2202HT2206OB00049224 - INANDA NU TO INANDA-GLEBE

APPROVED ROUTES 1, 2, 3, 4,5 NEWTOWN ABC TRANS MINIBUS OWNERS ASSOCIATION ROUTE 1 1. INNER CIRCLE ROUTES WITHIN NEWTOWN A, B, & C, SOWETO & INANDA GLEBE A.FROM A TAXI RANK CORNER OF KING BHEKUZULU ROAD AND AN ACCESS ROAD TO NEWTOWN "A", LEFT INTO KING BHEKUZULU ROAD, TURN LEFT BEFORE THE MARKET, PROCEED ALONG THIS ROAD PARALLEL TO SOWETO, PROCEED UNTIL INTERSECTION WITH KING BHEKUZULU ROAD, PROCEED TO THE RANK CORNER OF KING BHEKUZULU ROAD PROAD AND THE ROAD TO INANDA NEWTOWN "A". "B. FROM THE RANK IN (1) ABOVE, LEFT INTO KING BHEKUZULU ROAD, PROCEED TO THE REFT "INTO KING BHEKUZULU ROAD, ROAD, PROCEED TO THE REFT "INTO KING BHEKUZULU ROAD, ROAD, PROCEED TO THE RANK IN (1) ABOVE, LEFT INTO KING BHEKUZULU ROAD, PROCEED TO THE RANK IN (1) ABOVE, LEFT INTO KING BHEKUZULU ROAD, PROCEED TO THE RANK IN (2) AND A GLEBE. TURN LEFT AND PROCEED TO THE ROAD TO INANDA GLEBE. TURN LEFT AND PROCEED ALONG AN UNNAMED ROAD UNTIL INTERSECTION WITH SOWETO GROVE, LEFT INTO UNNAMED ROAD TO INANDA GLEBE. TURN LEFT AND PROCEED ALONG AN UNNAMED ROAD UNTIL INTERSECTION WITH SOWETO GROVE, LEFT INTO SOWETO GROVE, LEFT INTO KING BHEKUZULU ROAD, RIGHT INTO KHUPHUKA GROVE, LEFT INTO PHAPHAMA AVENUE, PROCEED TURNING LEFT INTO PHAPHAMA AVENUE, TURN RIGHT INTO M25..... "C. FROM THE RANK CORNER OF KING BHEKUZULU ROAD AND THE ACCESS ROAD TO "NEWTOWN "A", TURN RIGHT INTO KING BHEKUZULU ROAD, RIGHT INTO AN ACCESS ROAD, LEFT INTO KING BHEKUZULU ROAD, LEFT INTO SINAMUVA DRIVE, RIGHT INTO SOMLANDELA DRIVE, RIGHT INTO AN UNNAMED ROAD, LEFT INTO SINAMUVA DRIVE, RIGHT INTO SOMLANDELA DRIVE, RIGHT INTO AN UNNAMED ROAD, LEFT INTO THE ROAD TO RIGHT INTO KING BHEKUZULU ROAD, INTO AN OCCESS ROAD, LIGHT INTO KING BHEKUZULU ROAD, INTO SOWETO GROVE, RIGHT INTO AN UNNAMED ROAD, LEFT INTO THE ROAD TO RIGHT INTO KING BHEKUZULU ROAD, INTO SOMLANDELA DRIVE, RIGHT INTO AN UNNAMED ROAD, LEFT INTO THE ROAD TO RIGHT INTO KING BHEKUZULU ROAD, INTO MODE DATO TO ROAD TO "NEWTOWN" "A", RIGHT INTO KING BHEKUZULU ROAD, INTO SOWETO GROVE, RIGHT INTO SENZAKAHLE WALK, RIGHT INTO



LGKZNG08-2021-JUN **REGION: ALL** 

#### 12.5 2206OA21004R00049226 - NEWTOWN TO DURBAN METRO

3. FROM ANY OF THE INNER CIRCLE ROUTE ABOVE TO DURBAN (AND RETURN AS PER ROUTES IN 5). 3.1. OLD NORTH COAST ROAD"

NORTH COAST ROAD PASS CONNAUGHT BRIDGE INTO UMGENI ROAD, ALONG UMGENI ROAD INTO SOLDIERS WAY, SOLDIERS WAY TAXI RANK INTO FIELD STREET, LEOPOLD STREET, WARWICK AVENUE INTO CENTENARY ROAD TAXI RANK.

N2 ON RAMP TO SPAGHETTI JUNCTION ALONG N3. INTO OLD DUTCH ROAD. LEFT INTO CENTENARY ROAD AND PROCEED TO CENTENARY ROAD TAXI

3.3. VIA POINT.

ALONG UMGENI ROAD, ARGYLE ROAD, BRICKHILL ROAD, POINT ROAD, BAY TERRACE, STANGER STREET, ORDNANCE ROAD, LEFT INTO SOLDIERS WAY, RIGHT INTO QUEENS STREET, RIGHT INTO FIELD STREET, RIGHT INTO SOLDIER'S WAY TAXI RANK.

(RESTRICTED FROM PICKING UP OR SETTING DOWN INTERMEDIATE PASSENGERS FROM ARGYLE ROAD TO ORDNANCE ROAD ON FORWARD AND RETURN JOURNEYS).

12.6 2206OA21004R00049228 - INANDA NEWTOWN TO DURBAN METRO

ALONG ANY OF THE INNER CIRCLE ROUTES ABOVE, INTO AND ALONG THE M25, RIGHT INTO THE N2, INTO THE M19/ M21 OFF-RAMP, RIGHT INTO THE M19, INTO SHEPSTONE ROAD, RIGHT INTO CROMPTON STREET, RIGHT INTO OLD MAIN ROAD, LEFT INTO ANDERSON ROAD AND PROCEED TO HILL STREET TAXI RANK AND RETURN ALONG THE SAME ROUTE IN REVERSE.

OLD MAIN BOAD, INTO RICHMOND BOAD, INTO TRAFFORD BOAD, HILLCLIMB BOAD, KHAYALAMI BOAD, CIBCUIT BOAD, MALCOLM BOAD, ALBERT ROAD, ALEXANDER ROAD TO WESTMED AND RETURN ALONG ALEXANDER ROAD, LEFT INTO RICHMOND ROAD, INTO OLD MAIN ROAD, RIGHT INTO ANDERSON ROAD AND PROCEED TO HILL STREET TAXI RANK AND RETURN ALONG THE SAME ROUTE IN REVERSE.

12.7 NU2202HT2206OB00049224 - INANDA TO INANDA

APPROVED ROUTES 1, 2, 3, 4, 5
FROM A TAXI RANK CORNER OF KING BHEKUZULU ROAD AND AN ACCESS ROAD TO
NEWTOWN "A", LEFT INTO KING BHEKUZULU ROAD, TURN RIGHT PROCEEDING ALONG KING BHEKUZULU ROAD, TURN LEFT BEFORE THE MARKET,
PROCEED ALONG THIS ROAD PARALLEL TO SOWETO, PROCEED UNTIL INTERSECTION WITH KING BHEKUZULU ROAD, PROCEED TO THE RANK CORNER OF KING BHEKUZULU ROAD AND THE ROAD TO INANDA NEWTOWN "A".

FROM THE RANK IN (1) ABOVE, LEFT INTO KING BHEKUZULU ROAD, PROCEED TURN LEFT " INTO KING BHEKUZULU ROAD, RIGHT INTO KING BHEKUZULU ROAD, LEFT INTO UNNAMED ROAD TO INANDA GLEBE. TURN LEFT AND PROCEED ALONG AN UNNAMED ROAD UNTIL INTERSECTION WITH SOWETO GROVE, LEFT INTO SOWETO GROVE, TURN RIGHT INTO KING BHEKUZULU DRIVE, ALONG SANDLWANA DRIVE INTO SIYAYA ROAD, LEFT INTO KING BHEKUZULU ROAD, RIGHT INTO KHUPHUKA GROVE, LEFT INTO PHAPHAMA AVENUE, PROCEED TURNING LEFT INTO PHAPHAMA AVENUE, TURN RIGHT INTO M25...

FROM THE RANK CORNER OF KING BHEKUZULU ROAD AND THE ACCESS ROAD TO "NEWTOWN "A", TURN RIGHT INTO KING BHEKUZULU ROAD, RIGHT INTO AN ACCESS ROAD, LEFT INTO KING BHEKUZULU ROAD, LEFT INTO SANDLWANA DRIVE, ALONG SANDLWANA DRIVE, INTO SIYAYA ROAD, RIGHT INTO KING BHEKUZULU ROAD, LEFT INTO SINAMUVA DRIVE, RIGHT INTO SOMLANDELA DRIVE, RIGHT INTO AN UNNAMED ROAD, LEFT INTO ITHENDELE DRIVE, LEFT INTO NTUZUMA ACCESS ROAD, RIGHT INTO M25.....

FROM A TAXI RANK CORNER OF KING BHEKUZULU ROAD AND ACCESS ROAD TO "NEWTOWN "A", RIGHT INTO KING BHEKUZULU ROAD, INTO ACCESS ROAD, INTO SOWETO GROVE, RIGHT INTO SENZAKAHLE WALK, RIGHT INTO MASICEBE WAY AND PROCEED TURNING LEFT INTO SOWETO GROVE, THEN RIGHT INTO KING BHEKUZULU ROAD, LEFT INTO SANDLWANA DRIVE AND PROCEED AS PER ROUTE (B) ABOVE



LGKZNG08-2021-JUN **REGION: ALL** 

Application Number: APP0129977 1)

> Applicant: TC MAJOLA ID NO 6204135663088

**ID NO. NOT APPLICABLE** 

3)

5)

Association: SONQOBA SIMUNYE TAXI OWNERS ASSOCIATION

Gazette Number: LGKZNG08-2021-JUN 2)

Applicant Address: O BOX 384

HARDING

4)

**Existing Licence Holder Address:** 6) NOT APPLICABLE

Type of application: NEW OPERATING LICENCE 7)

Existing Licence Holder: NOT APPLICABLE

Vehicle Type: MINIBUS 9) 11) Region: NINGIZMU 2

Operating Licence Number: LGKZN1203000140 8)

1 X 12 (SEATED) + 0 (STANDING) 10)

12.1 2206LS31001F10054814 - MARKET ROAD RANK 59 TO BIZANA.

FROM DURBAN MARKET ROAD TURN INTO M4 SOUTH COAST AND PROCEED TO THE N2 SOUTH COAST BOUND FREEWAY. TRAVEL PAST DURBAN AIRPORT, AMANZIMTOTI, UMKOMAAS, SCOTTBURGH, SEZELA, HIBBERDENE AND PORT SHEPSTONE TURN INTO R61. TRAVEL PAST MARGATE AIRPORT, MARGATE, PORT EDWARD, UMTAMVUMA RIVER, MITCHEL BRIDGE, WILD COAST INTERNATIONAL HOLIDAY RESORT, SEA VIEW STORE (DROP PASSENGERS) GUMZANA OFF RAMP (DROP PASSENGERS), LUKHOLO (DROP PASSENGERS), REDOUBT (DROP PASSENGERS), NTLAKWE (DROP PASSENGERS), QOTYANA (DROP PASSENGERS) AND TURN LEFT/RIGHT INTO BIZANA TAXI RANK (DROP PASSENGERS).

FROM BIZANA TAXI RANK PICK UP PASSENGERS TO DURBANS MARKET ROAD INTO R61 TOWARDS PORT EDWARD. TRAVEL PAST THE FOLLOWING POINTS QOTYANA, NTLAKWE, REDOUBT, LUKHOLO, GUMZANA OFF RAMP, SEA VIEW STORE, WILD COAST SUN AND CROSS UMTAMVUNAS MITCHEL BRIDGE PORT EDWARD, MARGATE, MARGATE AIRPORT AND PORT SHEPSTONE TURN INTO N2 FREEWAY. TRAVEL PAST HIBBERDENE, SEZELA, SCOTTBURGH, UMKOMAAS, AMANZIMTOTI, DURBAN AIRPORT TURN LEFT AND DRIVE ALONG THE FOLLOWING DROP UP POINTS. TURN INTO JOYNER ROAD (ISIPINGO WEST) AT THE JUNCTION TURN LEFT INTO JEFFELS AND TURN RIGHT INTO WILCOX. AT THE NEXT ROBOT DRIVE PAST INTERSECTION WITH BALTEX AND PROCEED PAST ROBOT INTERSECTION WITH STROUDE INTO R102 ISIPINGO RAIL. TURN LEFT INTO OLD MAIN ROAD TO REUNION. DRIVE TO ROBOT M30 UMLAZI AND TURN LEFT FOR ABOUT 100 METRES AND DROP PASSENGERS. TURN BACK INTO M30 AND REPOCEED TO ROBOT NEXT TO GET FELD AND SHOULD TO MAD TO MAD TO REUNION. PROCEED TO ROBOT NEXT TO GLEBELANDS HOSTEL (R102). DRIVE INTO M4 SOUTH COAST FREEWAY AND PROCEED TO MARKET ROAD

PROCEED TO ROBOT NEXT TO GLEBELANDS HOSTEL (R102). DRIVE INTO M4 SOUTH COAST FREEWAY AND PROCEED TO MARKET ROAD.

2206LS31005010054815 - DURBAN C BD TO FLAGSTAFF
FROM DURBAN'S MARKET ROAD TURN INTO M4 SOUTH COAST, PROCEED TO THE N2 SOUTH COAST BOUND FREEWAY. TRAVEL PAST DURBAN AIRPORT, AMANZIMTOTI, UMKOMAAS, SCOTTBURGH, SEZELA, HIBBERDENE AND PORT SHEPSTONE TURN INTO R61. TRAVEL PAST MARGATE AIRPORT, MARGATE, PORT EDWARD, UMTAMVUNA RIVER, MITCHEL BRIDGE, WILD COAST INTERNATIONAL HOLIDAY RESORT, SEA VIEW STORE (DROP PASSENGERS) GUMZANA OFF RAMP (DROP PASSENGERS), LULAKWE (DROP PASSENGERS), SULAMAN OFF RAMP (DROP PASSENGERS), LULAKWE (DROP PASSENGERS), OOTYANA (DROP PASSENGERS), NT DURN LEFT/RIGHT INTO BIZANA TAXI RANK AND DROP PASSENGERS), NT AUMILACU AND LUDEKEHALT, MAGUSHENI (DROP PASSENGERS), NT LEZI HALT (DROP PASSENGERS), MARASHU (DROP PASSENGERS) SIGCAU TRAINING SCHOOL (DROP PASSENGERS), ESIPHAQENI (DROP PASSENGERS), PROCEED AND TURN INTO FLAGSTAFF TAXI RANK AND DROP PASSENGERS. FROM FLAGSTAFF RANK PICK UP PASSENGERS AND TURN INTO R61. PROCEED TO DURBAN TRAVELLING PAST THE FOLLOWING ESIPHANGENI, SIGCAU TRAINING, MARASH, NTLENZI HALT. TRAVEL PAST BIZANA, REDOUBT STORE, GUMZANA OFF RAMP, WILD COAST SUN, UMTAMVUNA'S MITCHELS BRIDGE, PORT EDWARD, MARGATE, MARGATE AIRPORT AND PORT SHEPSTONE TURN INTO N2 FREEWAY. TRAVEL PAST HIBBERDENE, SEZELA, SCOTTBURGH, UMKOMAAS, AMANZIMTOTI. TURN INTO JOYNER ROAD (ISIPINGO WEST) AT THE JUNCTION TURN LEFT INTO JEFFELS AND TURN RIGHT INTO WILCOX. AT THE NEXT ROBOT DRIVE PAST INTERSECTION WITH BALTEX AND PROCEED PAST ROBOT INTERSECTION WITH STROUD INTO OR102 ISIPINGO RAIL. TURN INTO MIC DLD MAIN ROAD TO REUNION. DRIVE TO M30 UMLAZI AND TURN LEFT FOR ABOUT 100 METRES AND DROP PASSENGERS. TURN BACK INTO M30 AND PROCEED TO ROBOT NEXT TO GLEBLANDS HOSTELS (R102). DRIVE INTO M4 SOUTH COAST FREEWAY AND PROCEED TO MARKET ROAD. 12.2 AND PROCEED TO MARKET ROAD

12.3 21004R22026D10054816 - MARKET ROAD RANK 59 TO HARDING.

FROM DURBANS MARKET ROAD TURN INTO M4 SOUTH COAST, PROCEED TO THE N2 SOUTH COAST BOUND FREEWAY. TRAVEL PAST DURBAN AIRPORT, AMANZIMTOTI, UMKOMAAS, SCOTTBURGH, SEZELA, HIBBERDENE AND PORT SHEPSTONE TURN INTO N2 PASS MARBURG, PADDOCK AND IZINGOLWENI TO HARDING.

FROM HARDING TAXI RANK PICK UP PASSENGERS AND TURN INTO N2 AND PROCEED ALONG SAME ROAD UP TO ISIPINGO. TURN INTO JOYNER FROM HARDING TAXTHANK PICK UP PASSENGERS AND TORN TION 10 N2 AND PHOCEED ALONG SAME HOAD UP TO ISIPINGO. TORN INTO JOYNEH ROAD (ISIPINGO WEST) AT THE JUNCTION TURN LEFT INTO JEFFLIS AND TURN RIGHT INTO WILCOX, AT THE NEXT ROBOT DRIVE PAST INTERSECTION WITH BALTEX AND PROCEED PAST ROBOT INTERSECTION WITH STROUD INTO R102 ISIPINGO RAIL TURN LEFT INTO OLD MAIN ROAD TO REUNION. DRIVE TO ROBOT M30 UMLAZI AND TURN LEFT FOR ABOUT 100 METRES AND DROP PASSENGERS. TURN BACK INTO M30 AND PROCEED TO ROBOT NEXT TO GLEBLANDS HOSTELS (R102) DRIVE INTO SOUTH COAST ROAD, UMBILO R102, ROSSBURGH, CONGELA, KING EDWARD HOSPITAL, DALBRIDGE TURN INTO GALE STREET AND PROCEED TO WEST STREET, TURN INTO WARWICK AVENUE, TURN RIGHT INTO ALICE STREET, TURN LEFT INTO ALBERT, TURN RIGHT INTO UMNGENI, TURN INTO SOLDIERS WAY, TURN INTO LEOPOLD STREET AND INTO MARKET

12.4 2206RK31005O10054836 - PINETOWN TO FLAGSTAFF.

FROM PINETOWN TAXI RANK (OPPOSITE GOLDEN PLATE TAKE AWAY AND MALLS PHARMACY) PICK UP PASSENGERS AND PROCCED ALONG HILL STREET AT THE ROBOT TURN LEFT INTO MOODIE STREET AT THE NEXT ROBOT TURN RIGHT INTO OLD MAIN ROAD AND PROCCED ALONG HILL STREET. DRIVE INTO M13 TOWARDS N3 FREEWAY TO DURBAN. TRAVEL PASS BRISTON ROAD AND PROCEED ALONG N3 TO DURBANS CITY CENTER TURN INTO M4, PROCEED TO THE N2 SOUTH COAST BOUND FREEWAY. THAVEL PASSES DURBAN AIRPORT, AMANZIMTOTI, UMKOMAAS, SCOTTBURGH, SEZELA, HIBBERDENE AND PORT SHEPSTONE TURN INTO R1. TRAVEL PASS MARGATE AIRPORT, PORT EDWARD, UMTAMVUNA RIVER, MITCHEL BRIDGE, WILD COAST INTERNATIONAL HOLIDAY RESORT, SEA VIEW STORE (DROP PASSENGERS), GUMZANA OFF RAMP (DROP PASSENGERS), LUKHOLO (DROP PASSENGERS), REDOUBT (DROP PASSENGERS), NTLAKWE (DROP PASSENGERS), GOTYANA (DROP PASSENGERS) AND TURN LEFT/RIGHT INTO BIZANA TAXI RANK AND DROP PASSENGERS, VIA NOMLACU AND LUDEKEHALT, MAGUSHENI (DROP PASSENGERS), NTLEZI HALT (DROP PASSENGERS), MARASHU (DROP PASSENGERS) SIGCAU TRAINING SCHOOL (DROP PASSENGERS), ESIPHAQENI (DROP PASSENGERS), PROCEED AND TURN INTO FLAGSTAFT TAXI RANK AND DROP PASSENGERS. FROM FLAGSTAFT TAXI RANK TURN INTO R61 AND RIGHT INTO WILCOX. AT THE NEXT ROBOT DRIVE PAST INTERSECTION WITH BALLEX AND PROCEED PAST ROBOT INTERSECTION WITH STROUD INTO R102 ISIPINGO RAIL. TURN LEFT INTO OLD MAIN ROAD TO REIVING MAG NO REPORT OR DAST NO BULL AZI AND LUFT FOR ABOUT 100 METRES AND DROP PASSENGERS. TURN BACK INTO M30 AND PROCEED TO REDOR SAIL TURN LEFT FOR ABOUT 100 METRES AND DROP PASSENGERS. TURN BACK INTO M30 AND PROCEED TO REDORD TO ISIPINGO M4 SOUTH COAST TURN INTO NJ. TURN LEFT FOR ABOUT 100 METRES AND DROP PASSENGERS. TURN BACK INTO M30 AND PROCEED TO ROBOT NEXT TO GLEBLANDS HOSTELS (R102) DRIVE INTO M4 SOUTH COAST TURN LEFT TOO LD MAIN ROAD AND TURN INTO MICH RISH INTO HILL STREET AND DROP PASSENGERS AT PINETOWN TAXI RANK.



LGKZNG08-2021-JUN REGION: ALL

#### 12.5 2206RK22019O10054851 - PINETOWN TO MATATIELE.

FROM PINETOWN TAXI RANK (OPPOSITE GOLDEN PLATE TAKE AWAY AND MALLS PHARMACY) PICK UP PASSENGERS AND PROCCED ALONG HILL STREET AT THE ROBOT TURN LEFT INTO MOODIE STREET AT THE NEXT ROBOT TURN RIGHT INTO OLD MAIN ROAD AND PROCEED INTO CROMPTON STREET. DRIVE INTO M13 TOWARDS N3 FREEWAY TO DURBAN. TRAVEL PASS BRISTON ROAD AND PROCEED ALONG N3 TO DURBANS CITY CENTER TURN INTO M4, PROCEED TO THE N2 SOUTH COAST BOUND FREEWAY. TRAVEL PASS DURBAN AIRPORT, AMANZIMTOTI, UMKOMAAS, SCOTTBURGH, SEZELA, HIBBERDENE AND PORT SHEPSTONE AND PROCEED PAST IZINGOLWENI, HARDING, KOKSTAD (R166) TURN INTO KOKSTAD TAXI RANK.

#### RETURN

PICK UP PASSENGERS AND DRIVE INTO R166 ROAD AFTER KOKSTAD TURN INTO N2 TO DURBAN INTERNATIONAL AIRPORT. AT ISIPINGO DRIVE LEFT TURN INTO JOYNER ROAD (ISIPINGO WEST) AT THE JUNCTION TURN LEFT INTO JEFFELS AND TURN RIGHT INTO WILCOX. AT THE NEXT ROBOT DRIVE PAST INTERSECTION WITH STROUD INTO R102 ISIPINGO RAIL. TURN LEFT INTO OLD MAIN ROAD TO REUNION. DRIVE TO ROBOT M30 UMLAZI AND TURN LEFT FOR ABOUT 100 METRES AND DROP PASSENGERS. TURN BACK INTO M30 AND PROCEED TO ROBOT NEXT TO GLEBLANDS HOSTELS (R102) DRIVE INTO M4 SOUTH COAST FREEWAY AND PROCEED TO ISIPINGO M4 SOUTH CO LEFT TO OLD MAIN ROAD AND TURN INTO MOODIE STREET AND TURN RIGHT INTO HILL STREET AND DROP PASSENGERS AT PINETOWN TAXI RANK.

#### 12.6 2206RK22022210054852 - PINETOWN TO MT AYLIFF.

FROM PINETOWN TAXI RANK (OPPOSITE GOLDEN PLATE TAKE AWAY AND MALLS PHARMACY) PICK UP PASSENGERS AND PROCCED ALONG HILL STREET AT THE ROBOT TURN RIGHT INTO MODDIE STREET AT THE NEXT ROBOT TURN RIGHT INTO OLD MAIN ROAD AND PROCEED INTO CROMPTON STREET. DRIVE INTO M13 TOWARDS N3 FREEWAY TO DURBAN. TRAVEL PASS BRISTON ROAD AND PROCEED ALONG N3 TO DURBANS CITY CENTER TURN INTO M4, PROCEED TO THE N2 SOUTH COAST BOUND FREEWAY. TRAVEL PASS DURBAN AIRPORT, AMANZIMTOTI, UMKOMAAS, SCOTTBURGH, SEZELA, HIBBERDENE AND PORT SHEPSTONE. TRAVEL PAST IZINGOLWENI, HARDING, KOKSTAD, PHAKADE AND INTO MT AYLIFF TAXI RANK (DROP PASSENGERS).

#### RETURN.

FROM MT AYLIFF TAXI RANK PICK UP PASSENGERS AND RETURN ALONG SAME ROUTE TO ISIPINGO. TURN LEFT INTO JOYNER ROAD (ISIPINGO WEST) AT THE JUNCTION TURN LEFT INTO JEFFELS AND TURN RIGHT INTO WILCOX. AT THE NEXT ROBOT DRIVE PAST INTERSECTION WITH BALTEX AND PROCEED PAST ROBOT INTERSECTION WITH STROUD INTO R102 ISIPINGO RAIL. TURN LEFT INTO OLD MAIN ROAD TO REUNION. DRIVE TO ROBOT M30 UMLAZI AND TURN LEFT FOR ABOUT 100 METRES AND DROP PASSENGERS. TURN BACK INTO M30 AND PROCEED TO ROBOT NEXT TO GLEBLANDS HOSTELS (R102) DRIVE INTO M4 SOUTH COAST FREEWAY AND PROCEED TO ISIPINGO M4 SOUTH CO LEFT TO OLD MAIN ROAD AND TURN INTO MOODIE STREET AND TURN RIGHT INTO HILL STREET AND DROP PASSENGERS AT PINETOWN TAXI RANK.

#### 12.7 | 2206RK3202US10054857 - PINETOWN TO UMTATA

FROM PINETOWN TAXI RANK (OPPOSITE GOLDEN PLATE TAKE AWAY AND MALLS PHARMACY) PICK UP PASSENGERS AND PROCCED ALONG HILL STREET AT THE ROBOT TURN RIGHT INTO MODIE STREET AT THE NEXT ROBOT TURN RIGHT INTO OLD MAIN ROAD AND PROCEED INTO CROMPTON STREET. NO RIVE INTO M13 TOWARDS NS TREEWAY TO DURBAN, TRAVEL PASS BRISTON ROAD AND PROCEED ALONG NS TO DURBANS CITY CENTER TURN INTO M4, PROCEED TO THE N2 SOUTH COAST BOUND FREEWAY. TRAVEL PASS DURBAN AIRPORT, AMANZIMTOTI, UMKOMAAS, SCOTTBURGH, SEZELA, HIBBERDENE AND PORT SHEPSTONE. TRAVEL PAST IZINGOLWENI, HARDING, KOKSTAD, PHAKADE AND INTO MT AYLIFF, MOUNT FRERE, OUMBU, TSOLO AND TURN INTO UMTATA TAXI RANK DROP PASSENGERS.

## RETURN

FROM UMTATA TAXI RANK PICK UP PASSENGERS AND TURN BACK INTO N2 TRAVEL ALONG SAME ROUTE TO DURBAN INTERNATIONAL AIRPORT. AT ISIPINGO TURN LEFT INTO JOYNER ROAD (ISIPINGO WEST) AT THE JUNCTION TURN LEFT INTO JEFFELS AND TURN RIGHT INTO WILCOX. AT THE NEXT ROBOT DRIVE PAST INTERSECTION WITH BALTEX AND PROCEED PAST ROBOT INTERSECTION WITH STROUD INTO R102 ISIPINGO RAIL. TURN LEFT INTO OLD MAIN ROAD TO REUNION. DRIVE TO ROBOT M30 UMLAZI AND TURN LEFT FOR ABOUT 100 METRES AND DROP PASSENGERS. TURN BACK INTO M30 AND PROCEED TO ROBOT NEXT TO GLEBLANDS HOSTELS (R102) DRIVE INTO M4 SOUTH COAST FREEWAY AND PROCEED TO ISIPINGO M4 SOUTH CO LEFT TO OLD MAIN ROAD AND TURN INTO MOODIE STREET AND TURN RIGHT INTO HILL STREET AND DROP PASSENGERS AT PINETOWN TAXI RANK.

## 12.8 2206RK31001F10054858 - PINETOWN TO MZAMBA.

FROM PINETOWN TAXI RANK (OPPOSITE GOLDEN PLATE TAKE AWAY AND MALLS PHARMACY) PICK UP PASSENGERS AND PROCCED ALONG HILL STREET AT THE ROBOT TURN LEFT INTO MOODIE STREET AT THE NEXT ROBOT TURN RIGHT INTO OLD MAIN ROAD AND PROCEED INTO CROMPTON STREET. DRIVE INTO M13 TOWARDS N3 FREEWAY TO DURBAN. TRAVEL PASS BRISTON ROAD AND PROCCED ALONG N3 TO DURBANS CITY CENTER TURN INTO M4, PROCCED TO THE N2 SOUTH COAST BOUND FREEWAY. TRAVEL PASS DURBAN AIRPORT, MANDZIMTOTI, UMKOMAAS, SCOTTBURGH, SEZELA, HIBBERDENE AND PORT SHEPSTONE TURN INTO R61. TRAVEL PASS MARGATE AIRPORT, MARGATE, PORT EDWARD, UMTAMVUMA RIVER, MITCHEL BRIDGE, WILD COAST SUN INTERNATIONAL HOLIDAY RESORT, SEA VIEW STORE (DROP PASSENGERS) GUMZANA OFF RAMP (DROP PASSENGERS), LUKHOLO (DROP PASSENGERS), HAND TURN LEFT/RIGHT INTO BIZANA TAXI RANK AND DROP PASSENGERS).

## RETURN

FROM MZAMBA TAXI RANK PICK UP PASSENGERS AND TURN BACK INTO R61 TO DURBAN. AT ISIPINGO TURN LEFT INTO JOYNER ROAD (ISIPINGO WEST) AT THE JUNCTION TURN LEFT INTO JEFFELS AND TURN RIGHT INTO WILCOX. AT THE NEXT ROBOT DRIVE PAST INTERSECTION WITH BALTEX AND PROCEED PAST ROBOT INTERSECTION WITH STROUD INTO R102 ISIPINGO RAIL. TURN LEFT INTO OLD MAIN ROAD TO REUNION. DRIVE TO ROBOT M30 UMLAZI AND TURN LEFT FOR ABOUT 100 METRES AND DROP PASSENGERS. TURN BACK INTO M30 AND PROCEED TO ROBOT NEXT TO GLEBLANDS HOSTELS (R102) DRIVE INTO M4 SOUTH COAST FREEWAY AND PROCEED TO ISIPINGO M4 SOUTH CO LEFT TO OLD MAIN ROAD AND TURN INTO MOODIE STREET AND TURN RIGHT INTO HILL STREET AND DROP PASSENGERS AT PINETOWN TAXI RANK.

## 12.9 2206RK22067A10054860 - 25. PINETOWN TO PORT SHEPSTONE.

FROM PINETOWN TAXI RANK (OPPOSITE GOLDEN PLATE TAKE AWAY AND MALLS PHARMACY) PICK UP PASSENGERS AND PROCCED ALONG HILL STREET AT THE ROBOT TURN LEFT INTO MOODIE STREET AT THE NEXT ROBOT TURN RIGHT INTO OLD MAIN ROAD AND PROCEED INTO CROMPTON STREET. DRIVE INTO M13 TOWARDS N3 FREEWAY TO DURBAN. TRAVEL PASS BRISTON ROAD AND PROCEED ALONG N3 TO DURBAN?S CITY CENTER TURN INTO M4, PROCEED TO THE N2 SOUTH COAST BOUND FREEWAY. TRAVEL PASS DURBAN AIRPORT, AMANZIMTOTI, UMKOMAAS, SCOTTBURGH, SEZELA, HIBBERDENE TURN INTO R102 A AND PROCEED PASS UMZUMBE, PUMULA, MELVILLE, BANANA BEACH, SUNWICH PORT, ANERLEY, SOUTH PORT, SEA PARK, UMTENTWENI, PORT SHEPSTONE (TAXI CITY/RYDER STREET RANK).

## RETURN

FROM PORT SHEPSTONE TAXI RANK PROCEED ALONG THE SAME ROAD TO DURBANS INTERNATIONAL AIRPORT TURN LEFT INTO ISIPINGO. TURN LEFT INTO JOYNER ROAD (ISIPINGO WEST) AT THE JUNCTION TURN LEFT INTO JEFFELS AND TURN RIGHT INTO WILCOX. AT THE NEXT ROBOT DRIVE PAST INTERSECTION WITH BALTEX AND PROCEED PAST ROBOT INTERSECTION WITH STROUD INTO R102 ISIPINGO RAIL. TURN LEFT INTO OLD MAIN ROAD TO REUNION. DRIVE TO ROBOT M30 UMLAZI AND TURN LEFT FOR ABOUT 100 METRES. TURN BACK INTO M30 AND PROCEED TO ROBOT NEXT TO GLEBLANDS HOSTELS (R102) DRIVE INTO M4 SOUTH COAST FREEWAY AND PROCEED TO ISIPINGO M4 SOUTH CO LEFT TO OLD MAIN ROAD AND TURN INTO MOODIE STREET AND TURN RIGHT INTO HILL STREET AND DROP PASSENGERS AT PINETOWN TAXI RANK.



LGKZNG08-2021-JUN REGION: ALL

#### 12.10 2206LS31001F10054951 - 28. WEMA TO BIZANA.

FROM DURBANS MARKET ROAD TURN INTO M4 SOUTH COAST, PROCEED TO THE N2 SOUTH COAST BOUND FREEWAY. TRAVEL PAST DURBAN AIRPORT, AMANZIMTOTI, UMKOMAAS, SCOTTBURGH, SEZELA, HIBBERDENE AND PORT SHEPSTONE TURN INTO R61. TRAVEL PASS MARGATE AIRPORT, PORT EDWARD, UMTAMVUNA RIVER, MITCHEL BRIDGE, WILD COAST INTERNATIONAL HOLIDAY RESORT, SEA VIEW STORE (DROP PASSENGERS), GUMZANA OFF RAMP (DROP PASSENGERS), LUKHOLO (DROP PASSENGERS), REDOUBT (DROP PASSENGERS), NTLAKWE (DROP PASSENGERS), QOYTYNA (DROP PASSENGERS) AND TURN LEFT/RIGHT INTO BIZANA TAXI RANK AND DROP PASSENGERS VIA NOMLACU AND LUDEKE HALT.

#### RETURN.

FROM BIZANA TAXI RANK PICK UP PASSENGERS TO DURBANS MARKET ROAD VIA BROOK STREET. TURN INTO R61 TOWARDS PORT EDWARD. PICK UP PASSENGERS TRAVELING TO DURBAN AT THE FOLLOWING POINTS: QOTYANA, NTLAKWE, REDOUBT, LUKHOLO, GUMZANA OFF RAMP, SEA VIEW STORE, WILD COAST SUN AND CROSSS UMTAMVUNAS MITCHEL BRIDGE, TRAVEL PAST THE FOLLOWING PLACES PORT EDWARD, MARGATE, MARGATE AIRPORT AND PORT SHEPSTONE TURN INTO N2 FREEWAY. TRAVEL PAST HIBBERDENE, SEZELA, SCOTTBUGH, UMKOMAS, AMANZIMTOTI, DURBAN AIRPORT. DRIVE ALONG THE FOLLOWING DROP UP POINTS. TURN INTO JOYNER ROAD (ISIPINGO WEST) AT THE JUNCTION TURN LEFT INTO JEFFELS AND TURN RIGHT INTO WILCOX. AT THE NEXT ROBOT DRIVE PAST INTERSECTION WITH BALTEX AND PROCEED PAST ROBOT INTERSECTION WITH STROUD INTO 8102 ISIPINGO PAIL. TURN LEFT INTO OLD MAIN ROAD TO REUNION. DRIVE TO ROBOT MS0 UMLAZI AND TURN LEFT FOR ABOUT 100 METRES DROP PASSENGERS. TURN BACK INTO M30 AND PROCEED TO ROBOT NEXT TO GLEBLANDS HOSTELS AND PROCEED ALONG PENDLEBURY TO SWINTON ROAD TAXI RANK (WEMA).

#### 12.11 2206LS31005O10054952 - WAMA TO FLAGSTAFF

FROM DURBANS MARKET ROAD TURN INTO M4 SOUTH COAST, PROCEED TO THE N2 SOUTH COAST BOUND FREEWAY. TRAVEL PAST DURBAN AIRPORT, AMANZIMTOTI, UMKOMAAS, SCOTTBURGH, SEZELA, HIBBERDENE AND PORT SHEPSTONE TURN INTO R61. TRAVEL PASS MARGATE AIRPORT, PORT EDWARD, UMTAMVUNA RIVER, MITCHEL BRIDGE, WILD COAST INTERNATIONAL HOLIDAY RESORT, SEA VIEW STORE (DROP PASSENGERS) GUMZANA OFF RAMP (DROP PASSENGERS), LUKHOLO (DROP PASSENGERS), REDOUBT (DROP PASSENGERS), NTLAKWE (DROP PASSENGERS), AOYTYNA (DROP PASSENGERS) AND TURN LEFT/RIGHT INTO BIZANA TAXI RANK AND DROP PASSENGERS VIA NOMLACU AND LUDEKE HALT, MAGUSHENI (DROP PASSENGERS), NILCAVI TRAINING SCHOOL (DROP PASSENGERS), ESIPHAQENI (DROP PASSENGERS), PROCEED AND TURN INTO FLAGSTAFF TAXI RANK AND DROP PASSENGERS.

#### RETURN

FROM FLAGSTAFF RANK PICK UP PASSENGERS AND TURN INTO R61. PROCEED TO DURBAN TRAVELING PAST THE FOLLOWING: ESIPHAQENI (PICK UP PASSENGERS), SIGCAU TRAINING (PICK UP PASSENGERS), MARASHU (PICK UP PASSENGERS), THLEZI HALT (PICK UP PASSENGERS), TRAVEL PASSES BIZANA, REDOUBT STORE, GUMZANA OFF RAMP, WILD COAST SUN INTERNATIONAL, UMTAMVUNAS MITCHEL BRIDGE, PORT EDWARD, MARGATE, MARGATE AIRPORT AND PORT SHEPSTONE TURN INTO N2 FREEWAY. TRAVELING PASS HIBBERDEDNE, SEZELA, SCOTTBURGH, UMKOMAAS, AMANZIMTOTI. TURN INTO JOYNER ROAD (ISIPINGO WEST) AT THE JUNCTION TURN LEFT INTO JEFFELS AND TURN RIGHT INTO WILCOX AT THE NEXT ROBOT DRIVE PAST INTERSECTION WITH BALTEX AND PROCEED PAST ROBOT INTERSECTION WITH STROUD INTO F102 ISIPINGO RAIL. TURN LEFT INTO OLD MAIN ROAD TO REUNION. DRIVE TO ROBOT M30 UMLAZI AND TURN LEFT FOR ABOUT 100 METRES DROP PASSENGERS. TURN BACK INTO M30 AND PROCEED TO ROBOT NEXT TO GLEBLANDS HOSTELS (R102) AND PROCEED ALONG PENDLEBURY TO SWINTON ROAD TAXI RANK (WFMA)

## 12.12 2206LS22035T10054964 - WEMA TO MT FRERE.

FROM DURBAN'S MARKET ROAD TURN INTO M4 SOUTH COAST, PROCEED TO THE N2 SOUTH COAST BOUND FREEWAY. TRAVEL PAST DURBAN AIRPORT, AMANZIMTOTI, UMKOMAAS, SCOTTBURGH, SEZELA, HIBBERDENE AND PORT SHEPSTONE TURN INTO N2 PASS MARBURG, PADDOCK, IZINGOLWENI, HARDING PROCEED ALONG N2 PAST MOUNT AYLIFF, MOUNT FRERE.

## RETURN

FROM MOUNT FRERE TURN BACK INTO N2 TO DURBAN. AT ISIPINGO TURN LEFT TURN INTO JOYNER ROAD (ISIPINGO WEST) AT THE JUNCTION TURN LEFT INTO JEFFELS AND TURN RIGHT INTO WILCOX. AT THE NEXT ROBOT DRIVE PAST INTERSECTION WITH BALTEX AND PROCEED PAST ROBOT INTERSECTION WITH STROUD INTO R102 ISIPINGO RAIL. TURN LEFT INTO OLD MAIN ROAD TO REUNION. DRIVE TO ROBOT M30 UMLAZI AND TURN LEFT FOR ABOUT 100 METRES DROP PASSENGERS. TURN BACK INTO M30 AND PROCEED TO ROBOT NEXT TO GLEBLANDS HOSTELS (R102) AND PROCEED ALONG PENDLEBURY TO SWINTON ROAD TAXI RANK (WEMA).

## 12.13 2206LS3100LI10054965 - 37. WEMA TO UMTATA.

FROM DURBANS MARKET ROAD TURN INTO M4 SOUTH COAST, PROCEED TO THE N2 SOUTH COAST BOUND FREEWAY. TRAVEL PAST DURBAN AIRPORT, AMANZIMTOTI, UMKOMAAS, SCOTTBURGH, SEZELA, HIBBERDENE AND PORT SHEPSTONE TURN INTO N2 PASS MARBURG, PADDOCK, IZINGOLWENI, HARDING PROCEED ALONG N2 PAST MOUNT AYLIFF, MOUNT FRERE, QUMBU, TSOLO AND TURN INTO UMTATA TAXI RANK DROP PASSENGERS.

## RETURN

FROM UMTATA TAXI RANK PICK UP PASSENGERS AND TURN BACK INTO N2 TRAVEL ALONG SAME ROUTE TO DURBAN INTERNATIONAL AIRPORT. TURN INTO JOYNER ROAD (ISIPINGO WEST) AT THE JUNCTION TURN LEFT INTO JEFFELS AND TURN RIGHT INTO WILCOX. AT THE NEXT ROBOT DRIVE PAST INTERSECTION WITH BALTEX AND PROCEED PAST ROBOT INTERSECTION WITH STROUD INTO R102 ISIPINGO RAIL. TURN LEFT INTO OLD MAIN ROAD TO REUNION. DRIVE TO ROBOT M30 UMLAZI AND TURN LEFT FOR ABOUT 100 METRES DROP PASSENGERS. TURN BACK INTO M30 AND PROCEED TO ROBOT NEXT TO GLEBLANDS HOSTELS (R102) AND PROCEED ALONG PENDLEBURY TO SWINTON ROAD TAXI RANK (WEMA).

## 12.14 21004R21004R00054966 - WEMA TO MZAMBA

FROM DURBAN'S MARKET ROAD TURN INTO M4 SOUTH COAST, PROCEED TO THE N2 SOUTH COAST BOUND FREEWAY. TRAVEL PAST DURBAN AIRPORT, AMANZIMTOTI, UMKOMAAS, SCOTTBURGH, SEZELA, HIBBERDENE AND PORT SHEPSTONE TURN INTO R61. TRAVEL PAST MARGATE AIRPORT, MARGATE, PORT EDWARD, UMTAMVUNA RIVER, MITCHEL BRIDGE, WILD COAST SUN INTERNATIONAL HOLIDAY RESORT, SEA VIEW STORE (DROP PASSENGERS), NTLAKWE (DROP PASSENGERS), QOTYANA (DROP PASSENGERS) AND TURN LEFT/RIGHT INTO TAXI RANK.

## RETURN

FROM MZAMBA TAXI RANK INTO R61 TOWARDS PORT EDWARD. PICK UP PASSENGERS TRAVELING TO DURBAN AT THE FOLLOWING POINTS: QOTYANA, NTLAKWE, REDOUBT, LUKHOLO, GUMZANA OFF RAMP, SEA VIEW STORE, WILD COAST SUN AND CROSS UNTAMUNAS MITCHEL BRIDGE, TRAVEL PAST THE FOLLOWING PLACES PORT EDWARD, MARGATE, MARGATE AIRPORT AND PORT SHEPSTONE TURN INTO NE FREEWAY. TRAVEL PASS HIBBERDENE, SEZELA, SCOTTBURGH, UMKOMAAS, AMANZIMTOTI, DURBAN AIRPORT. TURN INTO JOYNER ROAD (ISIPINGO WEST) AT THE JUNCTION TURN LEFT INTO JEFFELS AND TURN RIGHT INTO WILCOX. AT THE NEXT ROBOT DRIVE PAST INTERSECTION WITH BALTEX AND PROCEED PAST ROBOT INTERSECTION WITH STROUD INTO R102 ISIPINGO RAIL. TURN LEFT INTO OLD MAIN ROAD TO REUNION, DRIVE TO ROBOT M30 UMLAZI AND TURN LEFT FOR ABOUT 100 METRES DROP PASSENGERS. TURN BACK INTO M30 AND PROCEED TO ROBOT NEXT TO GLEBLANDS HOSTELS (R102) AND PROCEED ALONG PENDLEBURY TO SWINTON ROAD TAXI RANK (WEMA).



LGKZNG08-2021-JUN REGION: ALL

#### 12.15 | 2206LS2100EI10054820 - DURBAN CBD TO MOUNT FRERE

FROM DURBANS MARKET ROAD TURN INTO M4 SOUTH COAST, PROCEED TO THE N2 SOUTH COAST BOUND FREEWAY. TRAVEL PAST DURBAN AIRPORT, AMANZIMTOTI, UMKOMAAS, SCOTTBURGH, SEZELA, HIBBERDENE AND PORT SHEPSTONE TURN INTO N2 PAST MARBURG, PADDOCK, IZINGOLWENI, HARDING PROCEED ALONG N2 TO MOUNT AYLIFF. PAST SUGAR BUSH PAST RHODE THEN TO MOUNT FRERE RANK.

#### RETURN

FROM MOUNT FRERE TAXI RANK PICK UP PASSENGERS AND TURN INTO N2 AND PROCEED ALONG SAME ROAD UP TO ISIPINGO. TURN INTO JOYNER ROAD (ISIPINGO WEST) AT THE JUNCTION TURN LEFT INTO JEFFELS AND TURN RIGHT INTO WILCOX. AT THE NEXT ROBOT DRIVE PAST INTERSECTION WITH BALTEX AND PROCEED PAST ROBOT INTERSECTION WITH STROUD INTO R102 ISIPINGO RAIL. TURN LEFT INTO OLD MAIN ROAD TO REUNION. DRIVE TO ROBOT M30 UMLAZI AND TURN LEFT FOR ABOUT 100 METRES AND DROP PASSENGERS. TURN BACK INTO M30 AND PROCEED TO ROBOT NEXT TO GLEBLANDS HOSTELS (R102) DRIVE INTO M4 SOUTH COAST FREEWAY AND PROCEED TO MARKET ROAD.

12.16
2206LS2100EG10054821 - DURBAN CBD TO MOUNT AYLIFF
FROM DURBAN'S MARKET ROAD TURN INTO M4 SOUTH COAST, PROCEED TO THE N2 SOUTH COAST BOUND FREEWAY. TRAVEL PAST DURBAN
AIRPORT, AMANZIMTOTI, UMKOMAAS, SCOTTBURGH, SEZELA, HIBBERDENE AND PORT SHEPSTONE TURN INTO N2 PASS MARBURG, PADDOCK,
IZINGOLWENI, HARDING PROCEED ALONG N2 TO MOUNT AYLIFF..

FROM MOUNT AYLIFF TAXI RANK PICK UP PASSENGERS AND TURN INTO N2 AND PROCEED ALONG SAME ROAD UP TO ISIPINGO. TURN INTO JOYNER ROAD (ISIPINGO WEST) AT THE JUNCTION TURN LEFT INTO JEFFELS AND TURN RIGHT INTO WILCOX. AT THE NEXT ROBOT DRIVE PAST INTERSECTION WITH BALTEX AND PROCEED PAST ROBOT INTERSECTION WITH STROUD INTO R102 ISIPINGO RAIL. TURN LEFT INTO OLD MAIN ROAD TO REUNION. DRIVE TO ROBOT M30 UMLAZI AND TURN LEFT FOR ABOUT 100 METRES AND DROP PASSENGERS. TURN BACK INTO M30 AND PROCEED TO ROBOT NEXT TO GLEBLANDS HOSTELS (R102) DRIVE INTO M4 SOUTH COAST FREEWAY AND PROCEED TO MARKET ROAD.

12.17 2206LS3100LI10054824 - DURBAN CBD TO UMTATA

FROM DURBANS MARKET ROAD TURN INTO M4 SOUTH COAST, PROCEED TO THE N2 SOUTH COAST BOUND FREEWAY. TRAVEL PAST DURBAN AIRPORT, AMANZIMTOTI, UMKOMAAS, SCOTTBURGH, SEZELA, HIBBERDENE AND PORT SHEPSTONE TURN INTO N2 PASS MARBURG, PADDOCK, IZINGOLWENI, HARDING PROCEED ALONG N2 PASS MOUNT AYLIFF, MOUNT FRERE, QUMBU, TSOLO, AND INTO UMTATA.

#### RETURN

FROM UMTATA TURN INTO JOYNER ROAD (ISIPINGO WEST) AT THE JUNCTION TURN LEFT INTO JEFFELS AND TURN RIGHT INTO WILCOX. AT THE NEXT ROBOT TAXI RANK PICK UP PASSENGERS AND TURN INTO N2 PROCEEDS ALONG SAME ROAD UP TO ISIPINGO. DRIVE PAST INTERSECTION WITH BALTEX AND PROCEED PAST ROBOT INTERSECTION WITH STROUD INTO R102 ISIPINGO RAIL. TURN LEFT INTO OLD MAIN ROAD TO REUNION. DRIVE TO ROBOT M30 UMLAZI AND TURN LEFT FOR ABOUT 100 METRES AND DROP PASSENGERS. TURN BACK INTO M30 AND PROCEED TO ROBOT NEXT TO GLEBLANDS HOSTELS (R102) DRIVE INTO M4 SOUTH COAST FREEWAY AND PROCEED TO MARKET ROAD.

12.18 2206LS3100FS10054826 - 10. MARKET ROAD 59 TO NTABANKULU RURAL.

FROM DURBANS MARKET ROAD TURN INTO M4 SOUTH COAST, PROCEED TO THE N2 SOUTH COAST. BOUND FREEWAY. TRAVEL PAST DURBAN AIRPORT, AMANZIMTOTI, UMKOMAAS, SCOTTBURGH, SEZELA, HIBBERDENE AND PORT SHEPSTONE TURN INTO N2 PASS MARBURG, PADDOCK, IZINGOLWENI, HARDING PROCEED ALONG N2 PASS MOUNT AYLIFF, TURN LEFT AT SUGAR BUSH AND PROCEED TO TABANKULU. TAXI RANK.

## RETURN

PICK UP PASSENGERS AND TURN INTO N2 AND PROCEED ALONG SAME ROAD UP TO ISIPINGO.TURN INTO JOYNER ROAD (ISIPINGO WEST) AT THE JUNCTION TURN LEFT INTO JEFFELS AND TURN RIGHT INTO WILCOX. AT THE NEXT ROBOT DRIVE PAST INTERSECTION WITH BALTEX AND PROCEED PAST ROBOT INTERSECTION WITH STROUD INTO R102 ISIPINGO RAIL. TURN LEFT INTO OLD MAIN ROAD TO REUNION. DRIVE TO ROBOT M30 UMLAZI AND TURN LEFT FOR ABOUT 100 METRES AND DROP PASSENGERS. TURN BACK INTO M30 AND PROCEED TO ROBOT NEXT TO GLEBLANDS HOSTELS (R102) DRIVE INTO M4 SOUTH COAST FREEWAY AND PROCEED TO MARKET ROAD.

## 12.19 2206LS2206LS00054829 - 11. MARKET ROAD 59 TO MZAMBIA.

FROM DURBANS MARKET ROAD TURN INTO M4 SOUTH COAST, PROCEED TO THE N2 SOUTH COAST BOUND FREEWAY. TRAVEL PAST DURBAN AIRPORT, AMANZIMTOTI, UMKOMAAS, SCOTTBURGH, SEZELA, HIBBERDENE AND PORT SHEPSTONE TURN INTO R61. TRAVEL PASS MARGATE AIRPORT, PORT EDWARD, UMTAMVUNA RIVER, MITCHEL BRIDGE, WILD COAST INTERNATIONAL HOLIDAY RESORT, SEA VIEW STORE (DROP PASSENGERS) GUMZANA OFF RAMP (DROP PASSENGERS), QOTYANA (DROP PASSENGERS) A AND TURN LEFT/RIGHT INTO BIZANA TAXI RANK AND DROP PASSENGERS.

## RETURN

FROM BIZANA TAXI RANK PICK UP PASSENGERS TO DURBANS MARKET ROAD VIA BROOK STREET. TURN INTO R61 TOWARDS PORT EDWARD. PICK UP PASSENGERS TRAVELING TO DURBAN AT THE FOLLOWING POINTS: QOTYNA, NTLAKWE, REDOUBT, LUKHOLO, GUMZANA OFF RAMP, SEA VIEW STORE, WILD COAST AND CROSS UMTAMVUMAS, MICHEL BRIDGE, TRAVEL PASS THE FOLLOWING PLACES PORT EDWARD, MARGATE, MARGATE AND PORT SHEPSTONE TURN INTO N2 FREEWAY. TRAVEL PASS HIBBERDENE, SEZELA, SCOTTBURGH, UMKOMAAS, AMANZIMTOTI, DURBAN AIRPORT. DRIVE ALONG THE FOLLOWING DROP UP POINTS. TURN INTO JOYNER ROAD (ISIPINGO WEST) AT THE JUNCTION TURN LEFT INTO JEFFELS AND TURN RIGHT INTO WILCOX. AT THE NEXT ROBOT DRIVE PAST INTERSECTION WITH BALTEX AND PROCEED PAST ROBOT INTERSECTION WITH STROUD INTO RIOZ ISIPINGO RAIL. TURN LEFT INTO OLD MAIN ROAD TO REUNION. DRIVE TO ROBOT M30 UMLAZI AND TURN LEFT FOR ABOUT 100 METRES AND DROP PASSENGERS. TURN BACK INTO M30 AND PROCEED TO ROBOT NEXT TO GLEBLANDS HOSTELS (R102) DRIVE INTO M4 SOUTH COAST FREEWAY AND PROCEED TO MARKET ROAD.

## 12.20 21004R3100HF10054832 - MARKET ROAD RANK 59 TO PORT ST JOHNS

FROM DURBANS MARKET ROAD TURN INTO M4 SOUTH COAST, PROCEED TO THE N2 SOUTH COAST BOUND FREEWAY. TRAVEL PAST DURBAN AIRPORT, AMANZIMTOTI, UMKOMAAS, SCOTTBURGH, SEZELA, HIBBERDENE AND PORT SHEPSTONE TURN INTO R61. TRAVEL PASS MARGATE AIRPORT, PORT EDWARD, UMTAMVUNA RIVER, MITCHEL BRIDGE, WILD COAST INTERNATIONAL HOLIDAY RESORT, SEA VIEW STORE (DROP PASSENGERS) GUMZANA OFF RAMP (DROP PASSENGERS), OOTYANA (DROP PASSENGERS) A AND TURN LEFT/RIGHT INTO BIZANA TAXI RANK AND DROP PASSENGERS VIA NOMLACU AND LUDEKEHALT, MAGUSHENI (DROP PASSENGERS). NTLENZI HALT (DROP PASSENGERS MARASHU (DROP PASSENGERS), SIGCAU TRAINING SCHOOL (DROP PASSENGERS), ESIPHAQENI (DROP PASSENGERS) PROCEED PASS FLAGSTAFF, LUSIKISIKI AND IDROP PASSANGERS AT PORT ST. JOHNS TAXI RANK.

## RETURN

PICK UP PASSENGERS AND TURN INTO R61 TOWARDS DURBAN. TRAVEL UP TO ISIPINGO AND TURN INTO JOYNER ROAD (ISIPINGO WEST) AT THE JUNCTION TURN LEFT INTO JEFFELS AND TURN RIGHT INTO WILCOX. AT THE NEXT ROBOT DRIVE PAST INTERSECTION WITH BALTEX AND PROCEED PAST ROBOT INTERSECTION WITH STROUD INTO R102 ISIPINGO RAIL. TURN LEFT INTO OLD MAIN ROAD TO REUNION. DRIVE TO ROBOT M30 UMLAZI AND TURN LEFT FOR ABOUT 100 METTRES AND DROP PASSENGERS. TURN BACK INTO M30 AND PROCEED TO ROBOT NEXT TO GLEBLANDS HOSTELS (R102) DRIVE INTO M4 SOUTH COAST FREEWAY AND PROCEED TO MARKET ROAD.



LGKZNG08-2021-JUN REGION: ALL

#### 12.21 2206RK31001F10054834 - 14. PINETOWN TO BIZANA.

FROM PINETOWN TAXI RANK (OPPOSITE GOLDEN PLATE TAKE AWAY AND MALLS PHARMACY) PICK UP PASSENGERS AND PROCCED ALONG HILL STREET AT THE ROBOT TURN LEFT INTO MOODIE STREET AT THE NEXT ROBOT TURN RIGHT INTO OLD MAIN ROAD AND PROCEED INTO CROMPTON STREET. DRIVE INTO M13 TOWARDS N3 FREEWAY TO DURBAN. TRAVEL PASS BRISTON ROAD AND PROCEED ALONG N3 TO DURBANS CITY CENTER TURN INTO M4, PROCEED TO THE N2 SOUTH COAST BOUND FREEWAY. TRAVEL PASSES DURBAN AIRPORT, AMANZIMITOTI, UMKOMAAS, SCOTTBURGH, SEZELA, HIBBERDENE AND PORT SHEPSTONE TURN INTO R61. TRAVEL PASS MARGATE AIRPORT, PORT EDWARD, UMTAMVUNA RIVER, MITCHEL BRIDGE, WILD COAST INTERNATIONAL HOLIDAY RESORT, SEA VIEW STORE (DROP PASSENGERS) GUMZANA OFF RAMP (DROP PASSENGERS), LUKHOLO (DROP PASSENGERS), REDOUBT (DROP PASSENGERS), NTLAKWE (DROP PASSENGERS), QOTYANA (DROP PASSENGERS) AND TURN LEFT/RIGHT INTO BIZANA TAXI RANK AND DROP PASSENGERS).

#### RETURN

FROM BIZANA TAXI RANK PICK UP PASSENGERS AND TURN INTO R61. TRAVEL ALONG SAME ROAD TO ISIPINGO AND TURN INTO JOYNER ROAD (ISIPINGO WEST) AT THE JUNCTION TURN LEFT INTO JEFFELS AND TURN RIGHT INTO WILCOX. AT THE NEXT ROBOT DRIVE PAST INTERSECTION WITH BALTEX AND PROCEED PAST ROBOT INTERSECTION WITH STROUD INTO RID2 ISIPINGO RAIL. TURN LEFT INTO OLD MAIN ROAD TO REUNION. DRIVE TO ROBOT M30 UMLAZI AND TURN LEFT FOR ABOUT 100 METRES AND DROP PASSENGERS. TURN BACK INTO M30 AND PROCEED TO ROBOT NEXT TO GLEBLANDS HOSTELS (R102) DRIVE INTO M4 SOUTH COAST FREEWAY AND PROCEED TO MARKET ROAD.

#### 12 22 2206BK21007710054844 - 16 PINETOWN TO HARDING

FROM PINETOWN TAXI RANK (OPPOSITE GOLDEN PLATE TAKE AWAY AND MALLS PHARMACY) PICK UP PASSENGERS AND PROCCED ALONG HILL STREET AT THE ROBOT TURN RIGHT INTO MAIN ROAD AND PROCEED INTO CROMPTON STREET. DRIVE INTO M13 TOWARDS N3 FREEWAY TO DURBAN. TRAVEL PASS BRISTON ROAD AND PROCEED ALONG N3 TO DURBANS CITY CENTER TURN INTO M4, PROCEED TO THE N2 SOUTH COAST BOUND FREEWAY. THAVEL PASS DURBAN AIRPORT, AMANZIMTOTI, UMKOMAAS, SCOTTBURGH, SEZELA, HIBBERDENE AND PORT SHEPSTONE, IZINGOLWENI AND AT HARDING DROP PASSENGERS.

#### RETURN

FROM HARDING TAXI RANK TURN INTO N2 DURBAN AND PROCEED UP TO ISIPINGO AND TURN INTO JOYNER ROAD (ISIPINGO WEST) AT THE JUNCTION TURN LEFT INTO JEFFELS AND TURN RIGHT INTO WILCOX. AT THE NEXT ROBOT DRIVE PAST INTERSECTION WITH BALTEX AND PROCEED PAST ROBOT INTERSECTION WITH STRUDU INTO RIDGO SAIL. TURN LEFT INTO OLD MAIN ROAD TO REUNION, DRIVE TO ROBOT MASO UMLAZI AND TURN LEFT FOR ABOUT 100 METRES AND DROP PASSENGERS. TURN BACK INTO M30 AND PROCEED TO ROBOT NEXT TO GLEBLANDS HOSTELS (R102) DRIVE INTO M4 SOUTH COAST FREEWAY AND PROCEED TO ISIPINGO M4 SOUTH COAST TURN INTO N3, TURN LEFT INTO M7 QUEENSBURG INTO ST. JOHNS AVENUE NEXT ROBOT TURN LEFT TO OLD MAIN ROAD AND TURN INTO MOODIE STREET AND TURN RIGHT INTO HILL STREET AND DROP PASSENGERS AT PINETOWN TAXI RANK.

#### 12.23 21004R21008S10054847 - 17. PINETOWN TO IZINGOLWENI.

FROM PINETOWN TAXI RANK (OPPOSITE GOLDEN PLATE TAKE AWAY AND MALLS PHARMACY) PICK UP PASSENGERS AND PROCCED ALONG HILL STREET AT THE ROBOT TURN LEFT INTO MOODIE STREET AT THE NEXT ROBOT TURN RIGHT INTO OLD MAIN ROAD AND PROCEED INTO CROMPTON STREET. DRIVE INTO M13 TOWARDS N3 FREEWAY TO DURBAN. TRAVEL PASS BRISTON ROAD AND PROCEED ALONG N3 TO DURBANS CITY CENTER TURN INTO M4, PROCEED TO THE N2 SOUTH COAST BOUND FREEWAY. TRAVEL PASS DURBAN AIRPORT, AMANZIMTOTI, UMKOMAAS, SCOTTBURGH, SEZELA, HIBBERDENE AND PORT SHEPSTONE DROP PASSENGERS. TRAVEL TOWARDS PADDOCK TO IZINGOLWENI TAXI RANK.

## RETURN

FROM IZINGOLWENI TAXI RANK PICK UP PASSENGERS AND TURN BACK ALONG N2 TO DURBAN. DRIVE TO ISIPINGO AND TURN INTO JOYNER ROAD (ISIPINGO WEST) AT THE JUNCTION TURN LEFT INTO JEFFELS AND TURN RIGHT INTO WILCOX. AT THE NEXT ROBOT DRIVE PAST INTERSECTION WITH BALTEX AND PROCEED PAST ROBOT INTERSECTION WITH STROUD INTO R102 ISIPINGO RAIL. TURN LEFT INTO OLD MAIN ROAD TO REUNION. DRIVE TO ROBOT M30 UMLAZI AND TURN LEFT FOR ABOUT 100 METRES AND DROP PASSENGERS. TURN BACK INTO M30 AND PROCEED TO ROBOT NEXT TO GLEBLANDS HOSTELS (R102) PRIVE INTO M4 SOUTH COAST TREEWAY AND PROCEED TO ISIPINGO M4 SOUTH COAST TURN INTO N3, TURN LEFT INTO M7 QUEENSBURG INTO ST. JOHNS AVENUE NEXT ROBOT TURN LEFT TO OLD MAIN ROAD AND TURN INTO MOODIE STREET AND TURN RIGHT INTO HILL STREET AND DROP PASSENGERS AT PINETOWN TAXI RANK.

## 12.24 | 2206RK3203IY10054850 - 19. PINETOWN TO LUSIKISIKI.

FROM PINETOWN TAXI RANK (OPPOSITE GOLDEN PLATE TAKE AWAY AND MALLS PHARMACY) PICK UP PASSENGERS AND PROCCED ALONG HILL STREET AT THE ROBOT TURN LEFT INTO MOODIE STREET AT THE NEXT ROBOT TURN RIGHT INTO OLD MAIN ROAD AND PROCEED INTO CROMPTON STREET. DRIVE INTO M13 TOWARDS N3 FREEWAY TO DURBAN. TRAVEL PASS BRISTON ROAD AND PROCEED ALONG N3 TO DURBANS CITY CENTER TURN INTO M4, PROCEED TO THE N2 SOUTH COAST BOUND FREEWAY. TRAVEL PASS DURBAN AIRPORT, AMANZIMTOTI, UMKOMAAS, SCOTTBURGH, SEZELA, HIBBERDENE AND PORT SHEPSTONE TURN INTO R61. TRAVEL PASS MARGATE AIRPORT, MARGATE, PORT EDWARD, BIZANA, LUDEKE HALT, MAGUSHENI, NTLEZI HALT, FLAGSTAFF AND PROCEED TO LUSIKISIKI (DROP PASSENGERS).

## RETURN

FROM LUSIKISIKI TAXI RANK TURN INTO R61 AND PROCEED TOWARDS DURBAN TO ISIPINGO (M4 SOUTH COAST) AND TURN INTO JOYNER ROAD (ISIPINGO WEST) AT THE JUNCTION TURN LEFT INTO JEFFELS AND TURN RIGHT INTO WILCOX. AT THE NEXT ROBOT DRIVE PAST INTERSECTION WITH BALTEX AND PROCEED PAST ROBOT INTERSECTION WITH STROUD INTO R102 ISIPINGO RAIL. TURN LEFT INTO OLD MAIN ROAD TO REUNION. DRIVE TO ROBOT M30 UMLAZI AND TURN LEFT FOR ABOUT 100 METRES AND DROP PASSENGERS. TURN BACK INTO M30 AND PROCEED TO ROBOT NEXT TO GLEBLANDS HOSTELS (R102) DRIVE INTO M4 SOUTH COAST FREEWAY AND PROCEED TO ISIPINGO M4 SOUTH COAST TURN INTO M3, TURN LEFT INTO M7 QUEENSBURG INTO ST. JOHNS AVENUE NEXT ROBOT TURN LEFT TO OLD MAIN ROAD AND TURN INTO MOODIE STREET AND TURN RIGHT INTO HILL STREET AND DROP PASSENGERS AT PINETOWN TAXI RANK.

#### 

FROM PINETOWN TAXI RANK (OPPOSITE GOLDEN PLATE TAKE AWAY AND MALLS PHARMACY) PICK UP PASSENGERS AND PROCCED ALONG HILL STREET AT THE ROBOT TURN RIGHT INTO OLD MAIN ROAD AND PROCEED INTO CROMPTON STREET. DRIVE INTO M13 TOWARDS N3 FREEWAY TO DURBAN. TRAVEL PASS BRISTON ROAD AND PROCEED ALONG N3 TO DURBANS CITY CENTER TURN INTO M4, PROCEED TO THE N2 SOUTH COAST BOUND FREEWAY. TRAVEL PASS DURBAN AIRPORT, AMANZIMTOTI, UMKOMAAS, SCOTTBURGH, SEZELA, HIBBERDENE AND PORT SHEPSTONE. TRAVEL PAST IZINGOLWENI, HARDING, KOKSTAD, PHAKADE AND INTO MT AYLIFF, AND AT MOUNT FRERE TAXI RANK DROP PASSENGERS.

## RETURN

FROM MOUNT FRERE TAXI RANK PICK UP PASSENGERS TURN BACK TO N2 AND PROCEED TO DURBAN INTERNATIONAL AIRPORT. AT ISIPINGO TURN LEFT INTO JOYNER ROAD (ISIPINGO WEST) AT THE JUNCTION TURN LEFT INTO JEFFELS AND TURN RIGHT INTO WILCOX. AT THE NEXT ROBOT DRIVE PAST INTERSECTION WITH BALTEX AND PROCEED PAST ROBOT INTERSECTION WITH STROUD INTO R102 ISIPINGO RAIL. TURN LEFT INTO OLD MAIN ROAD TO REUNION. DRIVE TO ROBOT M30 UNLAZI AND TURN LEFT FOR ABOUT 100 METRES AND DROP PASSENGERS. TURN BACK INTO M30 AND PROCEED TO ROBOT NEXT TO GLEBLANDS HOSTELS (R102) DRIVE INTO M4 SOUTH COAST FREEWAY AND PROCEED TO ISIPINGO M4 SOUTH CO LEFT TO OLD MAIN ROAD AND TURN INTO MOODIE STREET AND TURN RIGHT INTO HILL STREET AND DROP PASSENGERS AT PINETOWN TAXI RANK.



LGKZNG08-2021-JUN REGION: ALL

#### 12.26 | 2206RK22067A10054862 - 25. PINETOWN TO PORT SHEPSTONE.

FROM PINETOWN TAXI RANK (OPPOSITE GOLDEN PLATE TAKE AWAY AND MALLS PHARMACY) PICK UP PASSENGERS AND PROCCED ALONG HILL STREET AT THE ROBOT TURN LEFT INTO MOODIE STREET AT THE NEXT ROBOT TURN RIGHT INTO OLD MAIN ROAD AND PROCEED INTO CROMPTON STREET. DRIVE INTO M13 TOWARDS N3 FREEWAY TO DURBAN. TRAVEL PASS BRISTON ROAD AND PROCEED ALONG N3 TO DURBANS CITY CENTER TURN INTO M4, PROCEED TO THE N2 SOUTH COAST BOUND FREEWAY. TRAVEL PASS DURBAN AIRPORT, AMANZIMTOTI, UMKOMAAS, SCOTTBURGH, SEZELA, HIBBERDENE TURN INTO R102 A AND PROCEED PASS UMZUMBE, PUMULA, MELVILLE, BANANA BEACH, SUNWICH PORT, ANERLEY, SOUTH PORT, SEA PARK, UMTENTWENI, PORT SHEPSTONE (TAXI CITY/RYDER STREET RANK).

#### RETURN

FROM PORT SHEPSTONE TAXI RANK PROCEED ALONG THE SAME ROAD TO DURBANS INTERNATIONAL AIRPORT TURN LEFT INTO ISIPINGO. TURN LEFT INTO JOYNER ROAD (ISIPINGO WEST) AT THE JUNCTION TURN LEFT INTO JEFFELS AND TURN RIGHT INTO WILCOX. AT THE NEXT ROBOT DRIVE PAST INTERSECTION WITH BALTEX AND PROCEED PAST ROBOT INTERSECTION WITH STROUD INTO R102 ISIPINGO RAIL. TURN LEFT INTO OLD MAIN ROAD TO REUNION. DRIVE TO ROBOT M30 UMLAZI AND TURN LEFT FOR ABOUT 100 METRES. TURN BACK INTO M30 AND PROCEED TO ROBOT NEXT TO GLEBLANDS HOSTELS (R102) DRIVE INTO M4 SOUTH COAST FREEWAY AND PROCEED TO ISIPINGO M4 SOUTH CO LEFT TO OLD MAIN ROAD AND TURN INTO MOODIE STREET AND TURN RIGHT INTO HILL STREET AND DROP PASSENGERS AT PINETOWN TAXI RANK.

#### 12.27 | 2206RK3203GK10054864 - 26. PINETOWN TO PORT ST JOHNS

FROM PINETOWN TAXI RANK (OPPOSITE GOLDEN PLATE TAKE AWAY AND MALLS PHARMACY) PICK UP PASSENGERS AND PROCEED ALONG HILL STREET AT THE ROBOT TURN LEFT INTO MOODIE STREET. AT THE NEXT ROBOT TURN RIGHT INTO OLD MAIN ROAD AND PROCEED INTO CROMPTON STREET. DRIVE TURN INTO M4 PROCEED TO THE N2 SOUTH COAST BOUND FREEWAY. TRAVEL PAST DURBAN INTERNATIONAL AIRPORT, AMANZIMTOTI, UMKOMAAS, SCOTTBURGH, SEZELA, HIBBERDENE AND PORT SHEPSTONE TURN INTO R61. TRAVEL PAST MARGATE AIRPORT, MARGATE, PORT EDWARD, BIZANA, FLAGSTAFF, LUSIKISIKI AND PORT ST. JOHNS TAXI RANK DROP PASSENGERS.

#### RETURN

FROM PORT ST. JOHNS TAXI RANK PICK UP PASSENGERS AND TURN INTO M7 QUEENSBURG TURN INTO ST. JOHNS AVENUE NEXT ROBOT TURN LEFT TO OLD MAIN ROAD AND TURN INTO MOODIE STREET AND TURN INTO HILL STREET AND DROP PASSENGERS AT PINETOWN TAXI RANK.

#### 12.28 | 2206RK3100KI10054868 - 27. PINETOWN TO TABANKULU.

FROM PINETOWN TAXI RANK (OPPOSITE GOLDEN PLATE TAKE AWAY AND MALLS PHARMACY) PICK UP PASSENGERS AND PROCCED ALONG HILL STREET AT THE ROBOT TURN RIGHT INTO MODIDE STREET AT THE NEXT ROBOT TURN RIGHT INTO OLD MAIN ROAD AND PROCEED INTO CROMPTON STREET. DRIVE INTO M13 TOWARDS N3 FREEWAY TO DURBAN. TRAVEL PASS BRISTON ROAD AND PROCEED ALONG N3 TO DURBANS CITY CENTER TURN INTO M4, PROCEED TO THE N2 SOUTH COAST BOUND FREEWAY. TRAVEL PASS DURBAN AIRPORT, AMANZIMTOTI, UMKOMAAS, SCOTTBURGH, SEZELA, HIBBERDENE AND PORT SHEPSTONE. TRAVEL PAST IZINGOLWENI, HARDING, KOKSTAD, MT AYLIFF AND NEAR SUGAR BUSH TURN LEFT TO TABANKULU TAXI TANK.

#### RETURN

FROM TABANKULU TAXI RANK PICK UP PASSENGERS TO DURBAN. PROCEED TO ISIPINGO. TURN LEFT INTO JOYNER ROAD (ISIPINGO WEST) AT THE JUNCTION TURN LEFT INTO JEFFELS AND TURN RIGHT INTO WILCOX. AT THE NEXT ROBOT DRIVE PAST INTERSECTION WITH BALTEX AND PROCEED PAST ROBOT INTERSECTION WITH STROUD INTO R102 ISIPINGO RAIL. TURN LEFT INTO OLD MAIN ROAD TO REUNION. DRIVE TO ROBOT M30 UMLAZI AND TURN LEFT FOR ABOUT 100 METRES DROP PASSENGERS. TURN BACK INTO M30 AND PROCEED TO ROBOT NEXT TO GLEBLANDS HOSTELS (R102) DRIVE INTO M4 SOUTH COAST FREEWAY.

## 12.29 2206LS21007710054953 - 30. WEMA TO HARDING

FROM DURBANS MARKET ROAD TURN INTO M4 SOUTH COAST, PROCEED TO THE N2 SOUTH COAST BOUND FREEWAY. TRAVEL PAST DURBAN AIRPORT, AMANZIMTOTI, UMKOMAAS, SCOTTBURGH, SEZELA, HIBBERDENE AND PORT SHEPSTONE TURN INTO N2 PASS MARBURG, PADDOCK AND IZINGOLWENI TO HARDING.

## RETURN

TURN INTO JOYNER ROAD (ISIPINGO WEST) AT THE JUNCTION TURN LEFT INTO JEFFELS AND TURN RIGHT INTO WILCOX. AT THE NEXT ROBOT DRIVE PAST INTERSECTION WITH BALTEX AND PROCEED PAST ROBOT INTERSECTION WITH STROUD INTO R102 ISIPINGO RAIL. TURN LEFT INTO OLD MAIN ROAD TO REUNION. DRIVE TO ROBOT M30 UMLAZI AND TURN LEFT FOR ABOUT 100 METRES DROP PASSENGERS. TURN BACK INTO M30 AND PROCEED TO ROBOT NEXT TO GLEBLANDS HOSTELS (R102) AND PROCEED ALONG PENDLEBURY TO SWINTON ROAD TAXI RANK (WEMA).

## 12.30 2206LS21008S10054954 - 31. WEMA TO IZINGOLWENI

FROM DURBANS MARKET ROAD TURN INTO M4 SOUTH COAST, PROCEED TO THE N2 SOUTH COAST BOUND FREEWAY. TRAVEL PAST DURBAN AIRPORT, AMANZIMTOTI, UMKOMAAS, SCOTTBURGH, SEZELA, HIBBERDENE AND PORT SHEPSTONE TURN INTO N2 PASS MARBURG, PADDOCK AND TURN LEFT TO IZINGOLWENI RANK.

## RETURN

TURN INTO JOYNER ROAD (ISIPINGO WEST) AT THE JUNCTION TURN LEFT INTO JEFFELS AND TURN RIGHT INTO WILCOX. AT THE NEXT ROBOT DRIVE PAST INTERSECTION WITH BALTEX AND PROCEED PAST ROBOT INTERSECTION WITH STROUD INTO R102 ISIPINGO RAIL. TURN LEFT INTO OLD MAIN ROAD TO REUNION. DRIVE TO ROBOT M30 JUNLAZI AND TURN LEFT FOR ABOUT 100 METRES DROP PASSENGERS, TURN BACK INTO M30 AND PROCEED TO ROBOT NEXT TO GLEBLANDS HOSTELS (R102) AND PROCEED ALONG PENDLEBURY TO SWINTON ROAD TAXI RANK (WEMA).

## 12.31 2206LS21009Z10054955 - 32. WEMA TO KOKSTAD.

FROM DURBANS MARKET ROAD TURN INTO M4 SOUTH COAST, PROCEED TO THE N2 SOUTH COAST BOUND FREEWAY. TRAVEL PAST DURBAN AIRPORT, AMANZIMTOTI, UMKOMAAS, SCOTTBURGH, SEZELA, HIBBERDENE AND PORT SHEPSTONE TURN INTO N2 PASS MARBURG, PADDOCK, IZINGOLWENI. HARDING AND TURN RIGHT INTO KOKSTAD.

## RETURN

TURN INTO JOYNER ROAD (ISIPINGO WEST) AT THE JUNCTION TURN LEFT INTO JEFFELS AND TURN RIGHT INTO WILCOX. AT THE NEXT ROBOT DRIVE PAST INTERSECTION WITH BALTEX AND PROCEED PAST ROBOT INTERSECTION WITH STROUD INTO R102 ISIPINGO RAIL. TURN LEFT INTO OLD MAIN ROAD TO REUNION. DRIVE TO ROBOT M30 UMLAZI AND TURN LEFT FOR ABOUT 100 METRES DROP PASSENGERS. TURN BACK INTO M30 AND PROCEED TO ROBOT NEXT TO GLEBLANDS HOSTELS (R102) AND PROCEED ALONG PENDLEBURY TO SWINTON ROAD TAXI RANK (WEMA).



LGKZNG08-2021-JUN REGION: ALL

#### 12.32 2206LS3203IY10054961 - 33. WEMA TO LISIKISIKI.

FROM DURBAN'S MARKET ROAD TURN INTO M4 SOUTH COAST, PROCEED TO THE N2 SOUTH COAST BOUND FREEWAY. TRAVEL PAST DURBAN AIRPORT, AMANZIMTOTI, UMKOMAAS, SCOTTBURGH, SEZELA, HIBBERDENE AND PORT SHEPSTONE.TURN INTO JOYNER ROAD (ISIPINGO WEST) AT THE JUNCTION TURN LEFT INTO JEFFELS AND TURN RIGHT INTO WILCOX. AT THE NEXT ROBOT DRIVE PAST INTERSECTION WITH BALTEX AND PROCEED PAST ROBOT THERSECTION WITH STROUD INTO R102 ISIPINGO RAIL. TURN LEFT INTO OLD MAIN ROAD TO REUNION. DRIVE TO ROBOT M30 UMLAZI AND TURN LEFT FOR ABOUT 100 METRES DROP PASSENGERS. TURN BACK INTO M30 AND PROCEED TO ROBOT NEXT TO GLEBLANDS HOSTELS (R102) AND PROCEED ALONG PENDLEBURY TO SWINTON ROAD TAXI RANK (WEMA).

#### 12.33 2206LS22019O10054962 - WEMA TO MATATIELE

FROM DURBANS MARKET ROAD TURN INTO M4 SOUTH COAST, PROCEED TO THE N2 SOUTH COAST BOUND FREEWAY. TRAVEL PAST DURBAN AIRPORT, AMANZIMTOTI, UMKOMAAS, SCOTTBURGH, SEZELA, HIBBERDENE AND PORT SHEPSTONE TURN INTO N2 PASS MARBURG, PADDOCK, IZINGOLWENI, HARDING PROCEED ALONG N2 TO MOUNT AYLIFF. PAST SUGAR BUSH, PAST RHODE THEN TO RANK.TURN INTO JOYNER ROAD (ISIPINGO WEST) AT THE JUNCTION TURN LEFT INTO JEFFELS AND TURN RIGHT INTO WILCOX. AT THE NEXT ROBOT DRIVE PAST INTERSECTION WITH BALTEX AND PROCEED PAST ROBOT INTERSECTION WITH STROUD INTO R102 ISIPINGO RAIL. TURN LEFT INTO OLD MAIN ROAD TO REUNION. DRIVE TO ROBOT M30 UMLAZI AND TURN LEFT FOR ABOUT 100 METRES DROP PASSENGERS. TURN BACK INTO M30 AND PROCEED TO ROBOT NEXT TO GLEBLANDS HOSTELS (R102) AND PROCEED ALONG PENDLEBURY TO SWINTON ROAD TAXI RANK (WEMA).

#### 12.34 | 2206LS22022210054963 - 35 WEMA TO MOUNT AYLIFE.

FROM DURBAN'S MARKET ROAD TURN INTO M4 SOUTH COAST, PROCEED TO THE N2 SOUTH COAST BOUND FREEWAY. TRAVEL PAST DURBAN AIRPORT, AMANZIMTOTI, UMKOMAAS, SCOTTBURGH, SEZELA, HIBBERDENE AND PORT SHEPSTONE TURN INTO N2 PASS MARBURG, PADDOCK, IZINGOLWENI, HARDING PROCEED ALONG N2 TO MOUNT AYLIFF.

#### RETURN

TURN INTO JOYNER ROAD (ISIPINGO WEST) AT THE JUNCTION TURN LEFT INTO JEFFELS AND TURN RIGHT INTO WILCOX. AT THE NEXT ROBOT DRIVE PAST INTERSECTION WITH BALTEX AND PROCEED PAST ROBOT INTERSECTION WITH STROUD INTO R102 ISIPINGO RAIL. TURN LEFT INTO OLD MAIN ROAD TO REUNION. DRIVE TO ROBOT M30 UMLAZI AND TURN LEFT FOR ABOUT 100 METRES DROP PASSENGERS. TURN BACK INTO M30 AND PROCEED TO ROBOT NEXT TO GLEBLANDS HOSTELS (R102) AND PROCEED ALONG PENDLEBURY TO SWINTON ROAD TAXI RANK (WEMA).

#### 12.35 21004R2100HE10054967 - WEMA TO PORT SHEPSTONE

FROM DURBANS MARKET ROAD TURN INTO M4 SOUTH COAST, PROCEED TO THE N2 SOUTH COAST BOUND FREEWAY. TRAVEL PAST DURBAN AIRPORT, AMANZIMTOTI, UMKOMAAS, SCOTTBURGH, SEZELA, HIBBERDENE. TURN INTO R102 A AND PROCEED PAST UMZUMBE, PUMULA, MELVILLE, BANANA BEACH, SUNWICH PORT, ARELLEY, SOUTH PORT, SEA PARK, UMTENTWENI. TRAVEL ALONG MARINE DRIVE, OLSO BEACH, SHELLY BEACH, ST. MITCHEALS, UVUNGO. MANABA (MARINE DRIVE), RAMSGATE, SANLAMEER, TRAFALGAR, PALM BEACH, PROCEED ALONG IZINGOLWENI ROAD TO BRAEMER STORE, MUNSTER, GLENMORE BEACH, LEISURE BAY, PORT EDWARD, WILD COAST SUN, CARRIBEAN ESTATE, MZAMBA CRAFT VILLAGE AND RETURN TO PORT SHEPSTONE (TAXI/RYDER STREET RANK). PROCEED INTO N2 TOLL ROAD TO DURBAN. TURN INTO JOYNER ROAD (ISIPINGO WEST) AT THE JUNCTION TURN LEFT INTO JEFFELS AND TURN RIGHT INTO WILCOX. AT THE NEXT ROBOT DRIVE PAST INTERSECTION WITH BALTEX AND PROCEED PAST ROBOT INTERSECTION WITH STROUD INTO R102 ISIPINGO RAIL. TURN LEFT INTO OLD MAIN ROAD TO REUNION. DRIVE TO ROBOT MOS UMLAZI, AND TURN LEFT FOR ABOUT 100 METRES DROP PASSEGERS. TURN BACK INTO M30 AND PROCEED TO ROBOT NEXT TO GLEBLANDS HOSTELS (R102) AND PROCEED ALONG PENDLEBURY TO SWINTON ROAD TAXI RANK (WEMA).

## 12.36 2206LS3203GK10054968 - WEMA TO PORT ST JOHNS

FROM DURBANS MARKET ROAD TURN INTO M4 SOUTH COAST, PROCEED TO THE N2 SOUTH COAST BOUND FREEWAY. TRAVEL PAST DURBAN AIRPORT, AMANZIMTOTI, UMKOMAAS, SCOTTBURGH, SEZELA, HIBBERDENE AND PORT SHEPSTONE TURN INTO R61. TRAVEL PAST MARGATE AIRPORT, MARGATE, PORT EDWARD, UMTAMVUNA RIVER, MITCHEL BRIDGE, WILD COAST INTERNATIONAL HOLIDAY RESORT, SEA VIEW STORE (DROP PASSENGERS), GUMZANA OFF RAMP (DROP PASSENGERS), LUKHOLO (DROP PASSENGERS), REDOUBT (DROP PASSENGERS), NTALKWE (DROP PASSENGERS), OOTYNA (DROP PASSENGERS) AND TURN LEFT/RIGHT INTO BIZANA TAXI RANK AND DROP PASSENGERS VIA NOMILACU AND LUDEKE HALT, MAGUSHENI (DROP PASSENGERS), NTLENZI HALT (DROP PASSENGERS), MARASHU (DROP PASSENGERS), SIGCAU TRAINING SCHOOL (DROP PASSENGERS), ESIPHAQENI (DROP PASSENGERS) PROCEED AND TURN INTO FLAGSTAFF TAXI RANK AND DROP PASSENGERS.

## RETURN

TURN INTO JOYNER ROAD (ISIPINGO WEST) AT THE JUNCTION TURN LEFT INTO JEFFELS AND TURN RIGHT INTO WILCOX. AT THE NEXT ROBOT DRIVE PAST INTERSECTION WITH BALTEX AND PROCEED PAST ROBOT INTERSECTION WITH STROUD INTO R102 ISIPINGO RAIL. TURN LEFT INTO OLD MAIN ROAD TO REUNION. DRIVE TO ROBOT M30 JUNLAZI AND TURN LEFT FOR ABOUT 100 METRES DROP PASSENGERS. TURN BACK INTO M30 AND PROCEED TO ROBOT NEXT TO GLEBLANDS HOSTELS (R102) AND PROCEED ALONG PENDLEBURY TO SWINTON ROAD TAXI RANK (WEMA).

## 12.37 | 2206LS3100KI10054970 - WEMA TO TABANKULU.

FROM DURBANS MARKET ROAD TURN INTO M4 SOUTH COAST, PROCEED TO THE N2 SOUTH COAST BOUND FREEWAY. TRAVEL PAST DURBAN AIRPORT, AMANZIMTOTI, UMKOMAAS, SCOTTBURGH, SEZELA, HIBBERDENE AND PORT SHEPSTONE. TRAVEL PAST IZINGOLWENI, HARDING, KOKSTAD, MT. AYLIFF AND NEAR SUGAR BUSH TURN LEFT TO TABANKULU TAXI RANK.

FROM TABANKULU TAXI RANK PICK UP PASSENGERS TO DURBAN. PROCEED TO ISIPINGO.TURN INTO JOYNER ROAD (ISIPINGO WEST) AT THE JUNCTION TURN LEFT INTO JEFFELS AND TURN RIGHT INTO WILCOX. AT THE NEXT ROBOT DRIVE PAST INTERSECTION WITH BALTEX AND PROCEED PAST ROBOT INTERSECTION WITH STROUD INTO R102 ISIPINGO RAIL TURN LEFT INTO OLD MAIN ROAD TO REUNION. DRIVE TO ROBOT M30 UMLAZI AND TURN LEFT FOR ABOUT 100 METRES DROP PASSENGERS. TURN BACK INTO M30 AND PROCEED TO ROBOT NEXT TO GLEBLANDS HOSTELS (R102) AND PROCEED ALONG PENDLEBURY TO SWINTON ROAD TAXI RANK (WEMA).

## 12.38 2206LS21008S10054817 - 4. MARKET ROAD RANK 59 TO IZINGOLWENI.

FROM DURBAN'S MARKET ROAD TURN INTO M4 SOUTH COAST, PROCEED TO THE N2 SOUTH COAST. BOUND FREEWAY. TRAVEL PAST DURBAN AIRPORT, AMANZIMTOTI, UMKOMAAS, SCOTTBURGH, SEZELA, HIBBERDENE AND PORT SHEPSTONE TURN INTO N2 PASS MARBURG, PADDOCK AND TURN LEFT TO IZINGOLWENI RANK. FROM IZINGOLWENI TAXI RANK PICK UP PASSENGERS AND TURN INTO N2 AND PROCEED ALONG SAME ROAD UP TO ISIPINGO. TURN INTO JOYNER ROAD (ISIPINGO WEST) AT THE JUNCTION TURN LEFT INTO JEFFELS AND TURN RIGHT INTO WILCOX. AT THE NEXT ROBOT DRIVE PAST INTERSECTION WITH BALTEX AND PROCEED PAST ROBOT INTERSECTION WITH STROUD INTO R102 ISIPINGO RAIL. TURN LEFT INTO OLD MAIN ROAD TO REUNION. DRIVE TO ROBOT M30 UMLAZI AND TURN LEFT FOR ABOUT 100 METRES AND DROP PASSENGERS. TURN BACK INTO M30 AND PROCEED TO ROBOT NEXT TO GLEBLANDS HOSTELS (R102) DRIVE INTO SOUTH COAST ROAD, UMBILO R102, ROSSBURGH, CONGELS, KING EDWARD HOSPITAL, DALB RIDGE TURN INTO GALE STREET AND PROCEED TO WEST STREET, TURN INTO WARWICK AVENUE, TURN RIGHT INTO ALICE STREET, TURN LEFT INTO ALBERT, TURN RIGHT INTO UMNGENI, TURN INTO SOLDIERS WAY, TURN INTO LEOPOLD STREET AND INTO MARKET ROAD.

CONTINUES ON PAGE 130 OF BOOK 2

Printed by and obtainable from the Government Printer, Bosman Street, Private Bag X85, Pretoria, 0001. Contact Centre Tel: 012-748 6200. eMail: info.egazette@gpw.gov.za Publications: Tel: (012) 748 6053, 748 6061, 748 6065



Vol: 15

# KwaZulu-Natal Province KwaZulu-Natal Province Isifundazwe saKwaZulu-Natali

# Provincial Gazette • Provinsiale Koerant • Igazethi Yesifundazwe

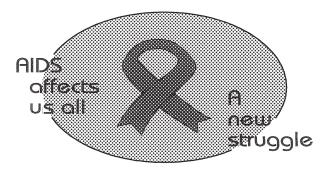
(Registered at the post office as a newspaper) • (As 'n nuusblad by die poskantoor geregistreer) (Irejistiwee njengephephandaba eposihhovisi)

**PIETERMARITZBURG** 

1 JULY 2021 1 JULIE 2021

Part 2 of 3

# We all have the power to prevent AIDS



Prevention is the cure

AIDS HEWUNE

No: 2301

0800 012 322

DEPARTMENT OF HEALTH

N.B. The Government Printing Works will not be held responsible for the quality of "Hard Copies" or "Electronic Files" submitted for publication purposes







LGKZNG08-2021-JUN REGION: ALL

12.39 2206LS22024E10054818 - 5. MARKET ROAD 59 TO KOKSTAD.

FROM DURBAN'S MARKET ROAD TURN INTO M4 SOUTH COAST, PROCEED TO THE N2 SOUTH COAST BOUND FREEWAY. TRAVEL PAST DURBAN AIRPORT, AMANZIMTOTI, UMKOMAAS, SCOTTBURGH, SEZELA, HIBBERDENE AND PORT SHEPSTONE TURN INTO N2 PASS MARBURG, PADDOCK, IZINGOLWENI, HARDING AND TURN RIGHT INTO KOKSTAD.

#### RETURN

FROM KOKSTAD TAXI RANK PICK UP PASSENGERS AND TURN INTO N2 AND PROCEED ALONG SAME ROAD UP TO ISIPINGO. TURN INTO JOYNER ROAD (ISIPINGO WEST) AT THE JUNCTION TURN LEFT INTO JEFFELS AND TURN RIGHT INTO WILCOX. AT THE NEXT ROBOT DRIVE PAST INTERSECTION WITH SELTEN WITH STROUD INTO RIOZ ISIPINGO RAIL.TURN LEFT INTO OLD MAIN ROAD TO REUNION. DRIVE TO ROBOT M30 WINAZI AND TURN LEFT FOR ABOUT 100 METRES AND DROP PASSENGERS.TURN BACK INTO M30 AND PROCEED TO ROBOT NEXT TO GLEBLANDS HOSTELS (R102) DRIVE INTO M4 SOUTH COAST FREEWAY AND PROCEED TO MARKET ROAD.

12.40

2206LS2100D510054819 - 6. MARKET ROAD 59 MATATIELE
FROM DURBAN'S MARKET ROAD TURN INTO M4 SOUTH COAST, PROCEED TO THE N2 SOUTH COAST BOUND FREEWAY. TRAVEL PAST DURBAN
AIRPORT, AMANZIMTOTI, UMKOMAAS, SCOTTBURGH, SEZELA, HIBBERDENE AND PORT SHEPSTONE TURN INTO N2 PASS MARBURG, PADDOCK,
IZINGOLWENI, HARDING AND TURN RIGHT INTO KOKSTAD AND PROCEED TO MATATIELE TAXI RANK PICK UP PASSENGERS.

#### RETURN

TURN INTO N2 AND PROCEED ALONG SAME ROAD UP TO ISIPINGO. TURN INTO JOYNER ROAD (ISIPINGO WEST) AT THE JUNCTION TURN LEFT INTO JEFFELS AND TURN RIGHT INTO WILCOX. AT THE NEXT ROBOT DRIVE PAST INTERSECTION WITH BALTEX AND PROCEED PAST ROBOT INTERSECTION WITH STROUD INTO R102 ISIPINGO RAIL. TURN LEFT INTO OLD MAIN ROAD TO REUNION. DRIVE TO ROBOT M30 UMLAZI AND TURN LEFT FOR ABOUT 100 METRES AND DROP PASSENGERS. TURN BACK INTO M30 AND PROCEED TO ROBOT NEXT TO GLEBLANDS HOSTELS (R102) DRIVE INTO M4 SOUTH COAST FREEWAY AND PROCEED TO MARKET ROAD.

12.41 | 2206LS22067A10054830 - 12. MARKET ROAD RANK 59 TO PORT SHEPSTONE.

FROM DURBAN'S MARKET ROAD TURN INTO M4 SOUTH COAST, PROCEED TO THE N2 SOUTH COAST BOUND FREEWAY. TRAVEL PAST DURBAN AIRPORT, AMANZIMTOTI, UMKOMAAS, SCOTTBURGH, SEZELA, HIBBERDENE. TURN INTO R102 A AND PROCEED PASS UMZUMBE, PUMULA, MELVILLE, BANANA BEACH, SUNWICH PORT, ANERLEY, SOUTH PORT, SEA PARK, UMTENTWENI, PORT SHEPSTONE (TAXI CITY/RYDER STREET RANK). IBETURN.

FROM PORT SHEPSTONE TAXI RANK PROCEED ALONG SAME ROAD TO DURBAN'S INTERNATIONAL AIRPORT TURN LEFT AT ISIPINGO. TURN INTO JOYNER ROAD (ISIPINGO WEST) AT THE JUNCTION TURN LEFT INTO JEFFELS AND TURN RIGHT INTO WILCOX. AT THE NEXT ROBOT DRIVE PAST INTERSECTION WITH BALTEX AND PROCEED PAST ROBOT INTERSECTION WITH STROUD INTO R102 ISIPINGO RAIL. TURN LEFT INTO OLD MAIN ROAD TO REUNION. DRIVE TO ROBOT M30 UMLAZI AND TURN LEFT FOR ABOUT 100 METRES. TURN BACK INTO M30 AND PROCEED TO ROBOT NEXT TO GLEBLANDS HOSTELS (R102) DRIVE INTO SOUTH COAST ROAD, UMBILO R102, ROSSBURGH, CONGELA, KING EDWARD HOSPITAL, DALBRIDGE TURN INTO GALE STREET AND PROCEED TO WEST STREET, TURN INTO WARWICK AVENUE, TURN RIGHT INTO ALICE STREET, TURN LEFT INTO ALBERT, TURN RIGHT INTO UMNGENI, TURN INTO SOLDIERS WAY, TURN INTO LEOPOLD STREET AND INTO MARKET ROAD.

12.42 2206RK21009Z10054848 - PINETOWN TO KOKSTAD

FROM PINETOWN TAXI RANK (OPPOSITE GOLDEN PLATE TAKE AWAY AND MALLS PHARMACY) PICK UP PASSENGERS AND PROCCED ALONG HILL STREET AT THE ROBOT TURN LEFT INTO MOODIE STREET AT THE NEXT ROBOT TURN RIGHT INTO OLD MAIN ROAD AND PROCEED INTO CROMPTON STREET. DRIVE INTO M13 TOWARDS N3 FREEWAY TO DURBAN. TRAVEL PASS BRISTON ROAD AND PROCEED ALONG N3 TO DURBAN'S CITY CENTER TURN INTO M4, PROCEED TO THE N2 SOUTH COAST BOUND FREEWAY. TRAVEL PASS OLD DURBAN AIRPORT, AMANZIMTOTI, UMKOMAAS, SCOTTBURGH, SEZELA, HIBBERDENE AND PORT SHEPSTONE DROP PASSENGERS. DRIVE PASS IZINGOLWENI, HARDING AND TURN INTO R166 TO KOKSTAD AND DROP PASSENGERS. FROM KOKSTAD TAXI RANK PICK UP PASSENGERS AND TRAVEL ALONG THE SAME ROUTE TO ISIPINGO AND TURN INTO JOYNER ROAD (ISIPINGO WEST) AT THE JUNCTION TURN LEFT INTO JEFFELS AND TURN RIGHT INTO WILCOX. AT THE NEXT ROBOT DRIVE PAST INTERSECTION WITH BALTEX AND PROCEED PAST ROBOT INTERSECTION WITH STROUD INTO R102 ISIPINGO RAIL. TURN LEFT INTO OLD MAIN ROAD TO REUNION. DRIVE TO ROBOT M30 UMLAZI AND TURN LEFT FOR ABOUT 100 METRES AND DROP PASSENGERS. TURN BACK INTO M30 AND PROCEED TO ROBOT NEXT TO GLEBLANDS HOSTELS (R102) DRIVE INTO M4 SOUTH COAST FREEWAY AND PROCEED TO ISIPINGO M4 SOUTH COAST TURN INTO N3, TURN LEFT INTO HILL STREET AND DROP PASSENGERS AT PINETOWN TAXI RANK.



LGKZNG08-2021-JUN **REGION: ALL** 

Application Number: APP0129981 1)

Applicant: K NGCONGO 3) ID NO. 8911025875089

Association: MIDLLOVO TAXI ASSOCIATION

Existing Licence Holder: SA NENE 5)

ID NO. 7102085701081

Type of application: NORMAL TRANSFER 7)

Vehicle Type: MINIBUS 9) Region: NINGIZMU 1

11)

Gazette Number: LGKZNG08-2021-JUN 2)

Applicant Address: 4) MPOFANE AREA MIDLLOVU 3750

**Existing Licence Holder Address:** 6) ROAD L 1957 EMFENI AREA MID-ILLOVO

8) Operating Licence Number: LGKZN1103000918

1 X 15 (SEATED) + 0 (STANDING) 10)

12.1 2209WC2209WC00050590 - KWAMKHONTO TO ISIPINGO

2209WC2209WC00050590 - KWAMKHONTO TO ISIPINGO
STARTING POINT AT KWAMKHONTO SUPERMARKET AND TURN RIGHT TO UMKHOMAZI ROAD WHICH IS L674 AND TURN RIGHT TO L675 WHICH IS
GOING TO EMATSHOLWANE HIGH SCHOOL TURN BACK TO THE ROAD L674 CONTINUE AND PASS YISE HIGH SCHOOL IN THAT ROAD CONTINUE UNTIL
YOU REACH EMATSHOLWANE AND PASS KWAMPOFANA HIGH PRIMARY UNTIL YOU REACH D1066 TURN WITH IT ON THE RING BACK AND JOIN THE
ROAD D1143 TURN LEFT AND REACH THE ROAD D158 PASS IT AND CROSS ULLOVU RIVER GOING STRAIGHT AND CONTINUE YOU WILL FIND JABULA
SUPERMARKET ON YOUR LEFT TURN LEFT BEFORE YOU REACH THE T- JUNCTION TAKE ESTON ROAD AND PASS MID ILLOVO WHERE WE MEET.
PASS ESTMONT ROAD ON THE RIGHT HAND SIDE PASS CALTEX GARAGE ON THE RIGHT ON YOUR LEFT THERE IS MID ILLOVO POLICE STATION
OPPOSITE POLICE STATION THERE IS A SPAR SUPERMARKET PASS THE RIVER (MSUNDUZI RIVER) GOING STRAIGHT THERE IS ROAD ON YOUR LEFT
STON ROAD PASS D148 WHICH IS GOING STRAIGHT WITH ESTON ROAD UNTIL YOU REACH RICHMOND ROAD WHICH IS R624 (R56) TAKE RIGHT
WHICH IS R624 YOU WILL FIND TANGBURGH ROAD WHICH IS R603 AND PASS EXIMWIN AT YOUR RIGHT SIDE GO DOWN WITH TANGSBURG ROAD YOU
WILL FIND D545 WHICH IS GOING TO EMAKHOLWENI AND TURN AT THE RING AND JOIN KINGSBURG ROAD AND CONTINUE AND TAKE D2174 AND
PASS EPITILA H.P. SCHOOL AND PASS D2174 WHICH IS AT YOUR RIGHT AND PASS L633 AT YOUR RIGHT AND ENTER WE TAKE NEW LOADS AT
WHICH TURNS AT YOUR RIGHT AND PASS D994 WHICH IS AT YOUR RIGHT AND PASS POTAD AT YOUR RIGHT FOR THE YOUR SECRET WIS WHICH IS GOING TO THE RIGHT AND PASS D993 WHICH IS AT YOUR RIGHT AND PASS POLWEN LOCATION AND PASS EDIMBINIL LOCATION WHICH IS AT YOUR RIGHT AND PASS POSS SENSIBLING ROAD AND PASS POSS SENSIBLING AND PASS POSS SENSIBLING AND PASS POSS SENSIBLING LOCATION WHICH IS AT YOUR RIGHT AND PASS POLWEN LOCATION AND PASS POSS SENSIBLING LOCATION WHICH IS
AT YOUR RIGHT AND PASS AD PASS BP GARAGE AND RAILWAY STATION IN JADWART STREET AND ENTER LEFT IN ALEXANDRA AVENUE ENTER
WITH LEFT WHERE YOU WILL FIND AN APPROVED TAXI RANK AND RETURN.

12.2

2209WC2209WC00050591 - MPEKULA TO ISIPINGO
FROM MPEKULA TURN ON THE RIGHT HAND SIDE TO MANGWANENI AND WE TURN BACK JOIN THE ROAD D1143 WHICH IS GOING TO NGILANYONI
AND RETURN AND PASS UMBO CLINIC ON YOUR LEFT HAND SIDE AND NGILANYONI H.P SCHOOL AND CONTINUE YOU WILL FIND EMANGWANENI
AND EMPEKULA AND RETURN WITH D1143 UNTIL YOU REACH D1065 ENTER WITH D1065 IT COMES TO EMAHLAVINI AND TURN AT THE
KWAMAKHONELA STORE AND RETURN AND JOIN D1143 CROSS ILLOVU AND TURN AT L64 ON YOUR RIGHT WHICH IS GOING TO ISIGODI WHERE YOU
REACH AN APPROVED TAXI RANK AND RETURN BACK AGAIN AND JOIN D1143 UNTIL WE REACH THE ROAD D158 ON THE LEFT HAND SIDE AND TURN
WITH IT WHICH LEADS TO KWAPHUTHAZA AND CROSS ILLOVU RIVER RAGIN UNTIL YOU REACH L674 AT KWAMKONTO SUPERMARKET RETURN BACK
TO D1143 JOIN IT UP TO KWAJABULA SUPERMARKET AND TAKE LEFT STRAIGHT TO MID ILLOVO POLICE STATION OPPOSITE POLICE STATION THERE IS SPAR
SUPERMARKET PASS THE RIVER (MSUNDUZI RIVER) GOING STRAIGHT WITH ESTON ROAD PASS D148 WHICH IS GOING STRAIGHT WITH ESTON
ROAD UNTIL YOU REACH RICHMOND ROAD WHICH IS R624 (R56) TAKE RIGHT WHICH IS R624 YOU WILL FIND TANGBURG WHICH IS R603 AND PASS
D175 WHICH IS ON YOUR LEFT AND PASS GUNTREE STORE WHICH IS ON YOUR RIGHT IF YOU ARE GOING WITH KINGSBURG ROAD AND PASS
D175 WHICH IS ON YOUR RIGHT HAND SIDE GO DOWN WITH TANGSBURG YOU WILL FIND D545 WHICH IS GOING TO EMAKHOLWENI AND TURN AT THE
RING AND JOIN KINGSBURG ROAD AND CONTINUE AND TAKE D2174 AND PASS EPITILA H.P SCHOOL AND PASS D9174 WHICH IS AT YOUR RIGHT AND
PASS L633 AT YOUR RIGHT AND ENTER WE TAKE NEW LOADS AT UMBUMBULU COURT AND WE PASS UMBUMBULU POLICE STATION PASS
SIBUSISIWE HIGH SCHOOL AND PASS P740 AT YOUR RIGHT AND PASS D983 WHICH TURNS AT YOUR RIGHT AND PASS D994 WHICH IS AT YOUR RIGHT AND PASS POLICE STATION PASS
SIBUSISIWE HIGH SCHOOL AND PASS P740 AT YOUR RIGHT AND PASS EPITILA H.P SCHOOL AND PASS D994 WHICH IS AT YOUR
RIGHT B. WE LEAVE KINGSBURG R603 AND TAKE M35 WHICH IS GOING TO ISIPINGO AND RETURN.

POLICE STATION WHICH IS AT YOUR RIGHT AND PASS SHELL GARAGE

12.3

APPROVED TAXI AND RETURN.

2209WC2209WC00050589 - NHLAZUKA TO ISIPINGO
THE STARTING POINT AT KWAMAKHONTO SUPERMARKET ON THE ROAD D1035 CONTINUE AND PASS THE ROAD L1116 ON THE LEFT HAND SIDE
PASS MBUTHISWENI CLINIC ON THE RIGHT HAND SIDE CONTINUE AND PASS M.P.C.C ROAD D1036 TURN LEFT WITH THIS ROAD PASS NGUBANE
STORE RETURN BACK TO D1035 CONTINUE UNTIL YOU REACH D2169 TURN RIGHT WITH THIS ROAD ON YOUR RIGHT HAND SIDE STRAIGHT TO L818
TURN RIGHT AND TURN ON THE RING BACK TO D1035 AND CONTINUE, PASS ST BURNAD MISSION ON THE HAND SIDE UNTIL YOU REACH THE ROAD
D1034 ON THE LEFT TURN ON THIS ROAD STRAIGHT TO NKUMANE HIGH SCHOOL AND RETURN BACK TO D1035 STRAIGHT TO T JUNCTION TURN ON
THE LEFT ROAD GOING TO RICHMOND TURN RIGHT TAKE THE ROAD D733 STRAIGHT TO T JUNCTION AGAIN. GO STRAIGHT UNTIL YOU MEET D2169
AND TURN BACK TO THE T JUNCTION TO ANOTHER T JUNCTION ON THE LEFT THERE IS ROAD GOING TO ROSEBANK AND RICHMOND TAKE RIGHT
STRAIGHT TO MID ILLOVO PASS ESMONT ROAD ON THE RIGHT HAND SIDE PASS THE CALTEX GARAGE ON THE RIGHT ON YOUR LEFT THERE IS MID
ILLOVO POLICE STATION OPPOSITE THERE IS A SPAR SUPERMARKET PASS THE CALTEX GARAGE ON THE RIGHT ON YOUR LEFT THERE IS MID
ILLOVO POLICE STATION OPPOSITE THERE IS A SPAR SUPERMARKET PASS THE CALTEX GARAGE ON THE RIGHT HAND ROAD WHICH IS R624 (R165) TAKE
RIGHT WHICH IS R624 YOU WILL YOU WILL FIND TANBURG ROAD WHICH IS R603 AND D175 WHICH IS ON YOUR LEFT AND PASS GUNTREE STORE
WHICH IS ON YOUR RIGHT IF YOU ARE GOING WITH KINGSBURG ROAD AND PASS EZIMWINI AT YOUR RIGHT HAND SIDE GO DOWN WITH
TANGSBURG ROAD YOU WILL FIND 5454 WHICH IS GOING TO EMAKHOLWENI AND TURN RIGHT AT THE RING AND JOIN KINGSBURG ROAD AND
CONTINUE AND TAKE D2174 AND PASS EPITILA H.P. SCHOOL AND PASS D2174 WHICH IS AT YOUR RIGHT AND PASS L633 AT YOUR RIGHT AND ENTER
WE TAKE NEW LOADS AT UMBUMBULU COURT AND WE PASS UMBUMBULU POLICE STATION PASS BY SIGN FING ROAD AND
CONTINUE AND TAKE D2174 AND PASS EPITILA H.P. SCHOOL AND PASS D994 WHICH IS AT YOUR RIGHT AND PASS BAS AT YOUR RIGHT AND ENTER
WE TAKE NEW LOADS AT



**REGION: ALL** 

12.4 2209WC2209WC00050592 - KWADWENGU TO ISIPINGO.

STARTING POINT AT KWADWENGU PASS DWENGU HIGH SCHOOL ON YOUR RIGHT HAND SIDE CONTINUE AND PASS MID ILLOVO PRIMARY ON YOUR LEFT CONTINUE TO MYALUZA STORE ON YOUR RIGHT YOU WILL FIND A T JUNCTION FROM ISMONT THEN TURN LEFT TO KWAJABULA STORE TO ANOTHER T- JUNCTION THERE IS ROSEBANK AND RICHMOND AND ESTON THEN TURN RIGHT TO ESTON ROAD PASS CALTEX GARAGE ON YOUR RIGHT YOU WILL FIND MID ILLOVO POLICE STATION OPPOSITE OPPOSITE POLICE STATION THERE IS A SPAR SUPERMARKET PASS THE RIVER (MSUNDUZI RIVER) GOING STRAIGHT WITH ESTON ROAD DO NOUR LEFT ESTON ROAD PASS DASS HAVE WHICH IS GOING STRAIGHT WITH ESTON ROAD UNTIL YOU REACH RICHMOND ROAD WHICH IS R624 (R56) TAKE RIGHT WHICH IS R624 YOU WILL FIND TANGSBURG ROAD WGICH IS R603 AND PASS D175 WHICH IS ON YOUR LEFT AND PASS GUNTREE STORE WHICH IS ON YOUR RIGHT IF YOU ARE GOING WITH KINGSBURG ROAD AND PASS EZIMWINI AT YOUR RIGHT HAND SIDE GO DOWN WITH TANGSBURG YOU WILL FIND D545 WHICH IS GOING TO EMAKHOLWENI AND TURN AT THE RING AND JOIN KINGSBURG ROAD AND CONTINUE AND TAKE D2174 AND PASS EPITILA H.P. SCHOOL AND PASS D2174 WHICH IS AT YOUR RIGHT AND PASS L633 AT YOUR RIGHT AND ENTER WE TAKE NEW LOADS AT UMBUMBULU COURT AND WE PASS UMBUMBULU POLICE STATION PASS SIBUSISIWE HIGH SCHOOL AND PASS P740 AT YOUR RIGHT AND PASS D983 WHICH TURNS AT YOUR RIGHT AND PASS AT YOUR RIGHT AND PASS D983 WHICH TURNS AT YOUR RIGHT AND PASS P440 AT YOUR RIGHT AND PASS ENSIMBINI LOCATION WHICH IS AT YOUR RIGHT AND PASS EPOLWENI POLICE STATION WHICH IS AT YOUR RIGHT FOR THE POLICE STATION PASS ENSIMBINI LOCATION WHICH IS AT YOUR RIGHT AND PASS EPOLWENI POLICE STATION WHICH IS AT YOUR LEFT PASS FOLWENI LOCATION AND PASS ENSIMBINI LOCATION WHICH IS AT YOUR RIGHT AND ENTER WE SARRED FOR THE RIVER IZIMBOKODO AND PASS MALIKAZI AND PASS SHELL GARAGE WHICH IS AT YOUR LEFT PASS WHICH IS AT YOUR RIGHT AND PASS BE GARAGE AND RAILWAYS TATION IN JADWART STREET AND ENTER IN ALEXANDRA STREET ENTER WITH LEFT WHERE YOU WILL FIND AN APPROVED TAXI RANK AND RETURN.

12.5 2209WC2209WC00050593 - FROM KWAMKHONTO ISIPINGO.

FROM KWAMKHONTO SUPERMARKET GO DOWN AND PASS FUNUNDU ON THE RIGHT PASS ILLOVU RIVER OR CROSS ILLOVU RIVER CONTINUE TO JOIN D1143 TURN LEFT JABULA STORE ON THE LEFT WHERE YOU WILL FIND AN APPROVED TAXI RANK PASS ESMONT ROAD ON THE RIGHT HAND SIDE PASS THE CALTEX GARAGE ON THE RIGHT ON YOUR LEFT THERE IS A BY ARE STORED TO POLICE STATION THERE IS A SPAR SUPERMARKET PASS THE RIVER (MSUNDUZI RIVER) GOING STRAIGHT THERE IS A ROAD ON YOUR LEFT ESTON ROAD PASS D148 WHICH IS GOING STRAIGHT WITH ESTON ROAD UNTIL YOU REACH RICHMOND ROAD WHICH IS R624 (R56) TAKE RIGHT WHICH IS R624 YOU WILL FIND TANGSBURG ROAD WHICH IS R603 AND PASS D175 WHICH IS ON YOUR LEFT AND PASS GUMTREE STORE WHICH IS ON YOUR RIGHT IF YOU ARE GOING WITH KINGSBURG ROAD AND PASS EZIMWINI AT YOUR RIGHT HAND SIDE GO DOWN WITH TANGSBURG YOU WILL FIND D545 WHICH IS GOING TO EMAKHOLWEN! AND TURN AT THE RING AND JOIN KINGSBURG ROAD AND CONTINUE AND TAKE D2174 AND PASS EG33 AT YOUR RIGHT AND ENTER WE TAKE NEW LOADS AT UMBUMBULU COURT AND WE PASS UMBUMBULU POLICE STATION PASS SIBUSISIWE HIGH SCHOOL AND PASS D994 WHICH IS AT YOUR RIGHT. WE LEAVE KINGSBURGH R603 AND TAKE M35 WHICH IS GOING TO ISIPINGO AND RETURN TO UMBUMBULU R603 AND PASS EDIOWEEN IPOLICE STATION WHICH IS AT YOUR LEFT AND PASS EFOLWEEN IPOLICE STATION WHICH IS AT YOUR LEFT AND PASS EGOLWEN IPOLICE STATION WHICH IS AT YOUR LEFT AND PASS MELUKAZI AND PASS SHELL GARAGE WHICH IS AT YOUR LEFT AND ENTER M35 WHICH LEADS TO ISIPINGO RAIL OLD MAIN ROAD AND PASS KWAMAKHUTHA ROAD M35 AND PASS BP GARAGE AND RAILWAY STATION IN JADWART STREET AND ENTER ALEXANDRA STREET ENTER LEFT WHERE YOU WILL FIND AN APPROVED TAX! RANK AND RETURN.

12.6 2209WC2209WC00050594 - ISMONT TO ISIPINGO.

APPROVED TAXI RANK FROM ISMONT TO ISIPINGO AND RETURN ON THE ROAD D410 FIND NGCONGO STORE ON THE RIGHT ONDINI PRIMARY SCHOOL ON YOUR LEFT ISMONT HIGH ON THE RIGHT CONTINUE TO KWAJABULA ON THE LEFT YOU TO MYALUZE STORE ON YOUR RIGHT YOU WILL FIND A T-JUNCTION FROM ISMONT THEN TURN LEFT INTO KWAJABULA STORE TO ANOTHER T-JUNCTION THERE IS ROSEBANK AND RICHMOND AND ESTON THEN TURN RIGHT TO ESTON ROAD PASS CALTEX GARAGE ON YOUR RIGHT YOU WILL FIND MID ILLOVO POLICE STATION OPPOSITE POLICE STATION THERE IS A SPAR SUPERMARKET PASS THE RIVER (MSUNDUZI RIVER) GOING STRAIGHT THERE IS A ROAD ON YOUR LEFT ESTON ROAD PASS D148 WHICH IS GOING STRAIGHT WITH ESTON ROAD UNTIL YOU REACH RICHMOND ROAD WHICH IS R624 (R56) TAKE RIGHT RIGHT AND PASS P740 AT YOUR RIGHT AND PASS SIBUSISIWE HIGH SCHOOL AND PASS P740 AT YOUR RIGHT AND PASS P740 AT YOU



LGKZNG08-2021-JUN **REGION: ALL** 

ı	1)	Α	pplication	Number:	APP0129987
---	----	---	------------	---------	------------

Applicant: JS MASANGO 3) ID NO. 6007090620088

Association: SWAYIMANA TAXI ASSOCIATION

Existing Licence Holder: MA MBHELE ID NO. 6904035821088 5)

Type of application: NORMAL TRANSFER 7)

Vehicle Type: MINIBUS 9) 11) Region: UMGUNGUNDLOVU

Gazette Number: LGKZNG08-2021-JUN 2)

Applicant Address: 4) O BOX 24 WARTBURG KWAZULU NATAL 3233

Existing Licence Holder Address: P O BOX 170 6)

WARTBURG SWAYIMANE 3233

Operating Licence Number: LGKZN0403002592 8)

1 X 15 (SEATED) + 0 (STANDING) 10)

12.1 2100M921004R10049475 - SWAYIMANE TO DURBAN VIA HAMMERSDALE AND PINETOWN.

OUTBOUND FROM: APPROVED TAXI RANK AT SWAYIMANE, LEFT INTO P423 LEFT INTO NAGEL DAM RD (MR1-3), RIGHT INTO R 103 INTO KELLY RD TO APPROVED TAXI RANK AT HAMMERSDALE DROP OFF PASSENGERS. NO PICKING UP AT HAMMERSDALE. RETURN TO R 103 RIGHT ONTO N3, LEFT AT M13 TAKE PINETOWN. WESTMEAD OFF RAMP, LEFT INTO OLD MAIN RD, RIGHT INTO MODDIE ST, RIGHT INTO HILL ST, LEFT INTO LINK RD TO APPROVED TAXI RANK AT PINETOWN. DROP OFF ONLY NO PICKING UP AT PINETOWN. INTO CHAPEL ST, RIGHT INTO CROMPTON ST, LEFT INTO M13, INTO N3, LEFT INTO M4, RIGHT INTO MARKET RD, RIGHT INTO UNIVERSITY AVE, RIGHT INTO LANCERS RD TO APPROVED RANK IN DURBAN, LANCERS RD RANK

INBOUND FROM: LANCERS RD RANK DURBAN, LEFT INTO WARWICK AVE, LEFT ONTO N3 NORTHBOUND, TAKE CATO RIDGE OFF RAMP, RIGHT INTO R 103, LEFT INTO NAGEL DAM RD, RIGHT INTO P423 TO APPROVED TAXI RANK IN SWAYIMANE. DROP OFF ON ROADS D1017, D457, D 1019 AND D1013 IN SWAYIMANE PERMITTED.

ALTERNATIVE INBOUND ROUTE:

FROM LANCERS RD RANK DURBAN, LEFT INTO WARWICK AVE INTO N3 NORTHBOUND, TAKE OFF RAMP AT GREYTOWN RD PIETERMARITZBURG INTO R33 RIGHT INTO R614 RIGHT INTO WINDYHILL RD LEFT INTO D599 TO APPROVED TAXI RANK AT SWAYIMANE.

12.2 2100M921006S10049477 - WARTBURG TO GREYTOWN

OUTBOUND FROM: APPROVED TAXI RANK IN WARTBURG INTO MILL RD, RIGHT INTO R614, RIGHT INTO NOODSBURG RD, LEFT INTO KHAMANZI RD, RIGHT INTO R33, RIGHT ONTO SERGEANT ST, TO APPROVED TAXI RANK IN GREYTOWN.

INBOUND FROM: APPROVED TAXI RANK IN GREYTOWN, INTO SERGEANT ST INTO R 33 INTO KHAMANZI RD, INTO NOODSBURG RD, INTO D681, INTO R614, INTO MILL RD TO APPROVED TAXI RANK IN WARTBURG.

12.3 2202L32100H310049474 - SWAYIMANE TO PIETERMARITZBURG.

OUTBOUND ROUTE: FROM APPROVED TAXI RANK AT SWAYIMANE INTO P423, LEFT INTO R614, LEFT INTO R33 INTO GREYTOWN RD, INTO CHURCH STREET, TURN RIGHT INTO RETIEF ST, RIGHT INTO BERG ST TO CHURCH ST RANK NO.5.

INBOUND ROUTE: FROM CHURCH ST RANK NO 5 INTO EAST ST, INTO CHURCH ST, INTO GREYTOWN RD, INTO R33 RIGHT INTO R614 INTO P423 TO APPROVED TAXI RANK AT SWAYIMANE.

12.4 2100M92100H310049478 - WARTBURG TO NEW HANOVER

OUTBOUND ROUTE: FROM APPROVED TAXI RANK AT WARTBURG INTO MILL RD, LEFT INTO R 614, RIGHT INTO SCHROEDER'S RD, LEFT INTO R 33 LEFT TO APPROVED TAXI RANK AT NEW HANOVER.

INBOUND ROUTE: FROM APPROVED TAXI RANK AT NEW HANOVER INTO R 33 INTO SCHROEDER RD INTO R 614, INTO MILL RD TO APPROVED TAXI

RANK AT WARTBURG.

12.5 2100M92100H310049476 - WARTBURG TO DALTON.

FROM APPROVED TAXI RANK IN WARTBURG INTO MILL RD, RIGHT INTO R 614, LEFT INTO D681 INTO NOODSBURG RD LEFT INTO DALTON TO

INBOUND ROUTE.

FROM APPROVED TAXI RANK AT DALTON, INTO NOODSBURG RD INTO D681INTO R614 INTO MILL RD TO APPROVED TAXI RANK AT WARTBURG.

5)



# **GAZETTE**

LGKZNG08-2021-JUN **REGION: ALL** 

1) Application Number: APP0129996

Applicant: T BUTHELEZI 3) ID NO. 7506065548082

Association: SIYANDA TAXI ASSOCIATION

Gazette Number: LGKZNG08-2021-JUN 2)

Applicant Address: 4) 1896 INANDA ROAD NEWLANDS WEST DURBAN KWA-ZULU NATAL

**Existing Licence Holder Address:** 6)

NOT APPLICABLE

Existing Licence Holder: NOT APPLICABLE

Type of application: NEW OPERATING LICENCE 7) Vehicle Type: MINIBUS 9)

11) Region: GREATER NORTH

**ID NO. NOT APPLICABLE** 

Operating Licence Number: LGKZN1403000678 8)

1 X 15 (SEATED) + 0 (STANDING) 10)

12.1

2206LD21004R00049580 - SIYANDA TO DURBAN
A. FORWARD JOURNEY:

1. SIYANDA EAST AND WEST INTO MALANDELA ROAD, INTO INANDA ROAD (M21), PROCEED ALONG INANDA HIGHWAY INTO INANDA ROAD,
SPRINGFIELD PARK INTO SEACOW LAKE ROAD, RIGHT INTO NORTH COAST (R102), INTO UMNGENI ROAD INTO SOLDIERS WAY, RIGHT TURN INTO
QUEEN STREET, RIGHT INTO RUSSEL STREET TO LEOPOLD STREET, RIGHT TURN TO WARWICK AVENUE INTO SIYANDA RANK AT ETNA LANE.
2. SIYANDA INTO MALANDELA ROAD, TO NEWLANDS EAST DRIVE, INTO QUEEN NANDI DRIVE, RIGHT TURN INTO NORTH COAST ROAD INTO UMGENI
ROAD, INTO SOLDIERS WAY, RIGHT INTO QUEEN STREET INTO RUSSEL STREET, TO LEOPOLD STREET, TO WARWICK AVENUE TO SIYANDA RANK AT
CORNER OF OLD DUTCH AND WARWICK AVENUE IN ETNA LANE.
3. SIYANDA TO MALANDELA ROAD INTO NEWLANDS EAST DRIVE TO QUEEN NANDI DRIVE, TURN TO N2, LEFT TO ON RAMP AND LEFT TURN INTO
UMNGENI ROAD (M19) BECOMING UMNGENI ROAD (R102) INTO SOLDIERS WAY, QUEEN STREET, RUSSEL STREET, INTO LEOPOLD STREET TO
WARRWICK AVENUE AND END AT SIYANDA RANK AT ETNA LANE.
4. SIYANDA EAST AND WEST TO MALANDELA ROAD, TO INANDA ROAD TO M19, INTO N2 TO N3, INTO OLD DUTCH ROAD, INTO ALICE STREET, INTO
SOLDIERS WAY, INTO LEOPOLD STREET INTO WARWICK AVENUE AND END AT SIYANDA
1. FROM RANK INTO WARWICK AVENUE, RIGHT INTO ALICE STREET, LEFT INTO ALBERT STREET, INTO UMNGENI ROAD, LEFT INTO SEA COW LAKE
ROAD, INTO INANDA HIGHWAY (M21), TO INANDA ROAD, INTO MALANDELA ROAD TO SIYANDA EAST & WEST TAXI RANK.
2. FROM TAXI RANK INTO WARWICK AVENUE, RIGHT INTO ALICE STREET, RIGHT INTO MARKET ROAD, RIGHT INTO LEOPOLD STREET INTO
CANONGATE ROAD, INTO N3, INTO N3, INTO M2, INTO MALANDELA ROAD TO SIYANDA HORDAY, INTO INANDA HIGHWAY, INTO INANDA ROAD, TO FRAMP LEFT INTO MARKET ROAD, RIGHT INTO LEOPOLD STREET INTO
CANONGATE ROAD, INTO N3, INTO M3, INTO M2, INTO MALANDELA ROAD TO SIYANDA HORDAY, INTO INANDA HIGHWAY, INTO INANDA ROAD TO
MALANDELA ROAD TO SIYANDA EAST & WEST TAXI RANK.
3. FROM TAXI RANK INTO WARWICK AVENUE INTO ALICE STREET INTO OLD FORT ROAD, INTO NMR AVENUE, RIGHT INTO MALANDELA ROAD, T



REGION: ALL

1)	Application Number: APP0130000	2)	Gazette Number: LGKZNG08-2021-JUN	
3)	Applicant: PS VILAKAZI	4)	Applicant Address:	
	ID NO. 8204086004082 Association: FREDVILLE TAXI OWNERS ASSOCIATION		18058 P O BOX INCHANGA	
			3670	
5)	Existing Licence Holder: L VILAKAZI	6)	Existing Licence Holder Address:	
,	ID NO. 3812255244084	٥,	P.O. BOX 115	
			INANDA, DURBAN KWA ZULU NATAL	
			4031	
7)	Type of application: NORMAL TRANSFER	8)	Operating Licence Number: LGKZN1503001700	
9)	Vehicle Type: MINIBUS	10)	1 X 15 (SEATED) + 0 (STANDING)	
11)	Region: DURBAN WEST	,		
12.1	22068T22068T00049313 - FREDVILLE INCHANGA TO CATO RIDGE ABATTOIR			
12.1	FROM FREDVILLE TAXI RANK TURN RIGHT INTO P1-3/ R103 TURN RIGHT IN AT THE ABATTOIR,	ΓΟ P423	/ EDDIE HAGAN DRIVE TOWARD CATO RIDGE ABATTOIR AND RANK	
	RETURN ALONG THE SAME ROUTE TO FREDVILLE IN REVERSE.			
12.2	22068T22068T00049314 - FREDVILLE INCHANGA TO PIETERMARITZBURG			
	FROM FREDVILLE TAXI RANK, TURN RIGHT INTO P1-3 / R103 PASS RADNOR CALTEX FILLING STATION, CATO RIDGE DROPPING PASSENGERS, RIGH			
	INTO N3, RIGHT INTO P418, RIGHT INTO P1-3, TURN AROUND AT CAMPERDOWN MAGISTRATE COURT PROCEED ALONG P1, REJOIN N3 AT UN ROAD TOWARDS PIETERMARITZBURG. FROM THE N3 TURN LEFT INTO OLD GREYTOWN ROAD/ CHURCH STREET, RIGHT INTO EAST STREET			
	INTO PIETERMARITZ STREET, RIGHT INTO PINE STREET, RIGHT INTO BERG STREET AND PROCEED TO THE TAXI RANK AT CORNER OF BERG AND RETIEF STREET AND RETURN INTO AND ALONG BERG STREET, RIGHT INTO EAST STREET, LEFT INTO OLD GREYTOWN ROAD, RIGHT INTO ON RAMF			
	INTO AND ALONG THE N3 TOWARDS CAMPERDOWN AND FOLLOW THE FORWARD ROUTE IN REVERSE TO FREDVILLE.			
12.3	22068T2206NE10049316 - FREDVILLE INCHANGA TO HILLCREST			
	4.1.FROM FREDVILLE TAXI RANK, TURN RIGHT INTO P1-3M, LEFT INTO P245	, LEFT I	NTO N3, LEFT INTO M13, LEFT INTO KASSIER ROAD DROPPING	
	PASSENGERS, RIGHT INTO OLD MAIN ROAD (R103) TOWARDS HILLCREST, LEFT INTO INANDA ROAD (M33), RIGHT INTO HILLCREST TAXI RANK AND RETURN ALONG THE SAME ROUTE TO FREDVILLE IN REVERSE.			
	4.2 FROM FREDVILLE TAXI RANK, TURN LEFT INTO P1-3 PROCEED ALONG F	P1-3/ R10	03 TOWARDS HILLCREST PASS DRUMMOND, BOTHA'S HILL	
	DROPPING PASSENGERS LEFT INTO INANDA ROAD, RIGHT INTO HILLCREST TAXI RANK AND RETURN ALONG THE SAME ROUTE TO FREDVILLE IN REVERSE.			
12.4	22068T2206RK10049317 - FREDVILLE INCHANGA TO PINETOWN			
	FROM FREDVILLE TAXI RANK, TURN RIGHT INTO P1-3, TURN LEFT INTO P245, LEFT INTO N3, LEFT INTO M13, PASS EMBERTON GILLITS, MAYTIME			
	STORES, KLOOF DROPPING PASSENGERS PASS FIELDS HILL LEFT INTO OI RANK AND RETURN ALONG THE SAME ROUTE TO FREDVILLE IN REVERSE.			
12.5	22068T21004R10049318 - FREDVILLE INCHANGA TO DURBAN			
	FROM FREDVILLE TAXI RANK, TURN RIGHT INTO P1-3, TURN LEFT INTO P 2			
	MARIANHILL TOLL PLAZA, LEFT INTO BEREA ROAD NORTH, DROPPING PAS RIGHT INTO SERVICE ROAD BEHIND ENGLISH MARKET, JOIN UNIVERSITY A			
	AT APPROVED RANKS FOR WHICH RANK PERMITS HAVE BEEN ISSUED (500/289, 600/609) AND RETURN FROM WILLS ROAD, LEFT INTO LANCERS ROAD, LEFT INTO WARWICK AVENUE, LEFT INTO CANONGATE ROAD, RIGHT TO JOIN N3 AND DRIVE BACK AS PER THE FORWARD ROUTE IN			
	REVERSE.	1030	THE TOTAL DELIVE BOOK AS I EIT THE FORWARD HOUTE IN	
12.6	22068T22065P10049315 - FREDVILLE INCHANGA TO HAMMARSDALE			
	FROM FREDVILLE TAXI RANK, TURN RIGHT INTO P1-3, TURN LEFT INTO P245, TURN RIGHT INTO P385, PROCEED ALONG P385 TOWARDS HAMMARSDALE, TURN LEFT INTO KELLY ROAD AND RANK OUTSIDE BEE GEE AND RETURN ALONG THE SAME ROUTE TO FREDVILLE IN REVERSE.			
$\overline{}$				

2)

4)

6)



# **GAZETTE**

LGKZNG08-2021-JUN REGION: ALL

1) Application Number: APP0130002

3) Applicant: MFEKA MM ID NO. 5907045529089

Association: PINETOWN TAXI OWNERS ASSOC.( HILL STREET)

5) Existing Licence Holder: NOT APPLICABLE ID NO. NOT APPLICABLE

7) Type of application: NEW OPERATING LICENCE

9) Vehicle Type: MINIBUS

11) Region: DURBAN WEST

8) Operating Licence Number: LGKZN1503000428

Existing Licence Holder Address: NOT APPLICABLE

Gazette Number: LGKZNG08-2021-JUN

10) 1 X 15 (SEATED) + 0 (STANDING)

Applicant Address:

KWAZULU-NATAL

3700

B1630 NOMVETHE RD MPUMALANGA T/SHIP

12.1 2206RK2209WC00049689 - PINETOWN TO ISIPINGO

FROM PINETOWN HILL STREET TAXI RANK SAME AS UMLAZI NMR UP TO N2, LEFT EXIT 154 LEFT INTO GRIMSBY ROAD, PASS CLAIRWOOD HOSPITAL TAXI STOP, DROPPING PASSENGERS-TAKE RIGHT INTO M30/SOUTH COAST ROAD, LEFT INTO PRINCE MCWAYIZENI DRIVE, LEFT INTO OLD SOUTH COAST ROAD, LEFT INTO R102 DROPPING PASSENGERS, BECOMING JEFFELS ROAD, LEFT ALONG JEFFELS ROAD, RIGHT INTO OLD MAIN ROAD AND RANK AT THE INTERSECTION OF OLD MAIN ROAD AND PARDY ROAD. RETURN TRIP: RETURN TO M35/OLD MAIN ROAD, TURN RIGHT INTO R102 AND LEFT INTO N2 AND TAKE LEFT TO N3 TAKE LEFT INTO M13, TAKE LEFT EDEN ROAD, RIGHT M5/ STAPLETON ROAD, LEFT M31/OLD MAIN ROAD, TURN RIGHT INTO CROMPTON STREET DROPPING PASSENGERS —TURN RIGHT INTO OLD MAIN ROAD, LEFT ANDERSON ROAD, LEFT STANFIELD LANE, RIGHT HILL STREET TAXI RANK

12.2 2206RK22065P00049688 - PINETOWN TO HAMMERSDALE

1.1. FROM PINETOWN HILL STREET TAXI RANK TURN RIGHT HILL STREET THEN JOINING ANDERSON ROAD - TURN LEFT AT THE ROBOT INTO OLD MAIN RD, RIGHT INTO M13 PROCEED TO KLOOF TAXI STOP-DROPPING -TO GILLITS TAXI STOP DROPPING AND PICKING UP PASSENGERS -TO EMBERTON TAXI STOP DROPPING AND PICKING UP PASSENGERS -DO NOT TAXI STOP DROPPING AND PICKING UP PASSENGERS -DO NOTHE N3 AT THE HAMMARSDALE INTERCHANGE TURN LEFT INTO 7985 PASS WALLERS GARAGE TAXI STOP DROPPING AND PICKING UP PASSENGERS-HAMMARSDALE (WEBBER) TAXI STOP DROPPING AND PICKING UP PASSENGERS-CROSS THE BRIDGE TOWARDS MPUMALANGA T/SHIP TURN LEFT TO UNIT 6(H) TAXI STOP DROPPING AND PICKING UP PASSENGERS-TO UNIT 3 (C) TAXI STOP DROPPING AND PICKING UP PASSENGERS UNIT 1 (A), BACK TO MPUMALANGA TAXI RANK DROPPING AND PICKING UP PASSENGERS UNIT 1 (A), BACK

NB : ROUTE TO BE OPERATED STRICTLY IN ACCORDANCE WITH AGREEMENT WITH MPUMALANGA TAXI ASSOCIATION – LIMITED TO 37 VEHICLES PER DAY.

1.2 PINETOWN TAXI RANK TO HAMMARSDALE INDUSTRIAL AREA.

FROM PINETOWN HILL STREET TAXI RANK, RIGHT HILL STREET THEN JOINING ANDERSON ROAD TURN LEFT INTO OLD MAIN RD PROCEED AND TURN RIGHT INTO M13 PASS KLOOF, DROOPING AND PICKING UP PASSENGERS, TO MAYTIME, DROPPING AND PICKING UP PASSENGERS, TO GILLITS DROPPING AND PICKING UP PASSENGERS, TO POLO PONY DROPPING AND PICKING UP PASSENGERS. JOINING N3 CLIFFDALE TAXI STOP DROPPING AND PICKING UP PASSENGERS, AND RETURN TO N3 AND PROCEED TO HAMMARSDALE INTERCHANGE, LEFT INTO P385 DROPPING AND PICKING UP PASSENGERS, TO WALLERS GARAGE, DROPPING AND PICKING UP PASSENGERS, TURN LEFT TOWARDS HAMMARSDALE INDUSTRIAL AREA, DROPPING AND PICKING UP PASSENGERS, TURN RIGHT TO HAMMARSDALE SHOPPING AND PICKING UP PASSENGERS, TURN RIGHT TO WILLAGE, DROPPING AND PICKING UP PASSENGERS, RETURN BACK TO PINETOWN ALONG THE SAME ROUTE DROPPING AND PICKING UP PASSENGERS, RETURN BACK TO

NB: ROUTE TO BE OPERATED STRICTLY IN ACCORDANCE WITH AGREEMENT WITH MPUMALANGA TAXI ASSOCIATION - LIMITED TO 37 VEHICLES

12.3 2206RK2206SA00049693 - PINETOWN TO PHOENIX

FROM PINETOWN HILL STREET TAXI RANK TURN RIGHT INTO HILL STREET, JOINING ANDERSON ROAD, RIGHT INTO OLD MAIN ROAD PICKING UP PASSENGERS, TURN LEFT AT ST. JOHNS AVENUE (M19), TURN LEFT INTO N2, INTO THE M41 OFF-RAMP INTO PHOENIX HIGHWAY AND PROCEED TO HILL STREET TAXI RANK IN REVERSE.

12.4 2206RK2206L700049690 - 4. PINETOWN TO SPRINGFIELD PARK.

FROM HILL STREET TAXI RANK INTO HILL STREET, INTO ANDERSON ROAD, RIGHT INTO OLD MAIN ROAD (M31) LEFT INTO ST. JOHNS AVENUE (M19), PROCEED ALONG M19 TO THE INTERSECTION WITH N2. TURNS LEFT SERVICE ROAD, RIGHT INANDA ROAD (M21) AND PROCEED TO SPRINGFIELD INDUSTRIAL PARK ALONG PALMFIELD ROAD (PICK UP AND DROP OFF) AND RETURN ALONG THE SAME ROUTE TO PINETOWN IN REVERSE.

NB: NO RANKING IS PERMITTED IN SPRINGFIELD AND PASSENGERS MAY ONLY BE PICKED UP AND OR SET AT DESIGNATED TAXI STOPS



LGKZNG08-2021-JUN REGION: ALL

1) Application Number: APP0130004

Applicant: MJ NDLOVU ID NO. 5509135517089

3)

Association: CLERMONT AND KWADABEKA TAXI OWNERS ASS.

5) Existing Licence Holder: M NDLOVU

ID NO. 5604250853086

7) Type of application: NORMAL TRANSFER

9) Vehicle Type: MINIBUS

11) Region: DURBAN WEST

2) Gazette Number: LGKZNG08-2021-JUN

4) Applicant Address: C1996 KWADABEKA KWADABEKA 3610

6) Existing Licence Holder Address:

CLERNAVILLE 3602

8) Operating Licence Number: LGKZN1503002556

10) 1 X 15 (SEATED) + 0 (STANDING)

12.1 2206PC2206RK00048113 - KWADABEKA KK HOSTEL TO PINETOWN

FROM KK RANK TURN LEFT INTO NORTH ROAD TURN RIGHT INTO 12TH STREET JOIN DINKELMAN ROAD TURN RIGHT INTO SHEPSTONE ROAD TURN RIGHT INTO CROMPTON STREET TURN RIGHT INTO UNION LANE TURN LEFT INTO GLENUGIE ROAD JOIN MOODIE STREET TURN LEFT INTO HILL STREET INTO HILL STREET TAXI RANK AND RETURN WITH HILL STREET TURN LEFT INTO MOODIE STREET JOIN GLENUGIE ROAD TURN RIGHT INTO LAUTH STREET TURN LEFT INTO CROMPTON STREET TURN LEFT INTO SHEPSTONE ROAD TURN RIGHT INTO DUNKELMAN ROAD TURN RIGHT INTO 1ST AVENUE TURN LEFT INTO NORTH ROAD TURN RIGHT INTO AND INTO KK TAXI RANK.

12.2 2206PC2206R400048114 - KWADABEKA KK TO WESTMEAD

FROM KK TAXI RANK TURN LEFT INTO NORTH ROAD, TURN RIGHT INTO 12TH STREET, JOIN DINKELMAN ROAD TURN RIGHT INTO SHEPSTONE ROAD TURN LEFT INTO CROMPTON STREET TURN RIGHT INTO LAUTH STREET TURN LEFT INTO GLENUGIE ROAD TURN RIGHT INTO OLD MAIN ROAD, RICHMOND ROAD TURN RIGHT INTO TRAFFORD STREET JOIN GOODWOOD ROAD TURN LEFT INTO MAHOGANY ROAD TO A DESIGNATED TAXI STOP AND RETURN ALONG THE SAME ROUTE TO KK TAXI RANK. (11) KK TO WESTMEAD / METROFILE FROM KK TAXI RANK TURN LEFT INTO NORTH ROAD TURN RIGHT INTO 12TH STREET JOIN DINKELMAN ROAD TURN RIGHT INTO SHEPSTONE ROAD TURN RIGHT INTO CROMPTON STREET TURN RIGHT INTO LAUGHT STREET TURN LEFT INTO GLENUGIE ROAD TURN RIGHT INTO OLD MAIN ROAD RICHMOND ROAD TURN RIGHT INTO TRAFFORD STREET JOIN HILLCLIMB ROAD TO MONZA ROAD TO A DESIGNATED TAXI STOP AND RETURN ALONG THE SAME ROUTE TO KK TAXI RANK. (111) KK TO WESTMEAD / BAKERYFROM KK TAXI RANK TURN LEFT INTO NORTH ROAD, TURN RIGHT INTO 3RD AVENUE JOIN DINKELMAN ROAD TURN RIGHT INTO SHEPSTONE ROAD TURN RIGHT INTO CROMPTON STREET TURN RIGHT INTO LAUGHT ROAD, TURN LEFT INTO GLENUGIE ROAD, TURN RIGHT INTO CLARK ROAD TURN RIGHT INTO ALEXANDER ROAD TURN RIGHT INTO CLARK ROAD TURN RIGHT INTO ALEXANDER ROAD TO A DESIGNATED TAXI STOP AND RETURN ALONG THE SAME ROUTE TO KK TAXI RANK TURN LEFT INTO ALEXANDER ROAD TURN RIGHT INTO CLARK ROAD TURN RIGHT INTO ALEXANDER ROAD TURN RIGHT INTO CLARK ROAD TURN RIGHT INTO CROMPTON TURN RIGHT INTO CLARK ROAD TURN RIGHT INTO CROMPTON TURN RIGHT INTO CLARK ROAD TURN RIGHT INTO CROMPTON TURN RIGHT INTO CROMPTON

12.3 2206PB2206RK00048116 - CLERMONT TO PINETOWN

FROM CLERMONT TAXI RANK TURN RIGHT INTO CLERMONT ROAD JOIN POSSELT ROAD JOIN SHEPSTONE ROAD, TURN RIGHT INTO CROMPTON STREET, TURN RIGHT INTO UNION LANE, TURN LEFT INTO GLENUGIE ROAD JOIN MOODIE, TURN RIGHT INTO HILL STREET INTO HILL STREET TAXI RANK AND RETURN WITH HILL STREET TURN LEFT INTO MOODIE STREET JOIN GLENUGIE ROAD TURN RIGHT INTO LAUGHT STREET, TURN LEFT INTO CLERMONT ROAD JOIN CLERMONT ROAD TURN RIGHT INTO NORTH TO CLERMONT ROAD JOIN CLERMONT ROAD TURN RIGHT INTO NORTH TO CLERMONT TAXI RANK.

12.4 2206PB2206R400048117 - CLERMONT TO WESTMEAD

FROM CLERMONT TAXI RANK TURN RIGHT INTO CLERMONT ROAD JOIN POSSELT ROAD SHEPSTONE ROAD, TURN RIGHT INTO CROMPTON STREET TURN RIGHT INTO LAUGHT STREET TURN LEFT INTO GLENUGIE ROAD, TURN LEFT INTO OLD MAIN ROAD, JOIN RICHMOND ROAD, TURN RIGHT INTO TRAFFORD ROAD JOIN GOODWOOD ROAD, TURN LEFT INTO MAHOGANY ROAD A TO A DESIGNATED TAXI STOP AND RETURN ALONG THE SAME ROUTE TO CLERMONT TAXI RANK. (II)CLERMONT TO WESTMEAD/ METROFILE AND RETURN FROM CLERMONT TAXI RANK TURN RIGHT INTO CLERMONT TO WESTMEAD THAN RIGHT INTO CROMPTON STREET TURN RIGHT INTO LAUGHT STREET TURN LEFT INTO GLENUGIE ROAD TURN RIGHT INTO OLD MAIN ROAD JOIN RICHMOND ROAD TURN RIGHT INTO TRAFFORD ROAD JOIN HILLCLIMB ROAD TO MONZA ROAD TO A DESIGNATED TAXI STOP AND RETURN TO CLERMONT TAXI RANK ALONG THE SAME ROUTE. (III) CLERMONT TO WESTMEAD/BAKERY AND RETURN FROM CLERMONT TAXI RANK TURN RIGHT INTO CLERMONT ROAD JOIN POSSELT ROAD JOIN SHEPSTONE ROAD TURN RIGHT INTO CROMPTON STREET TURN RIGHT INTO LAUGHT STREET TURN LEFT INTO GLENUGIE ROAD TURN RIGHT INTO OLD MAIN ROAD JOIN RICHMOND ROAD TURN RIGHT INTO ALEXANDER ROAD TURN LEFT TO MALCOLM ROAD TURN RIGHT INTO CIRCUIT ROAD TURN RIGHT INTO CLERMONT TAXI RANK.

12.5 21004R2206RK00048118 - CLERMONT TO DURBAN

FROM CLERMONT TAXI RANK TURN RIGHT INTO CLERMONT ROAD, JOIN POSSELT ROAD, TURN LEFT INTO OTTO VOLEK ROAD JOIN STAPLETON ROAD, TURN RIGHT INTO M13 JOIN N3, WESTERN FREE WAY, TURN RIGHT INTO GREY STREET, TURN LEFT INTO WEST STREET, TURN LEFT INTO ALIWAL STREET, TURN LEFT INTO PINE STREET, TURN RIGHT INTO RUSSELL STREET, TURN LEFT INTO LEOPOLD STREET, JOIN MARKET STREET, UNIVERSITY AVENUE TURN RIGHT INTO RANK NO.231 WARPWICK AVENUE AND RETURN WITH WARRWICK AVENUE, TURN LEFT INTO CANNONGATE ROAD ONTO N3 OFF RAMP AND USE SAME ROUTE TO CLERMONT TAXI RANK.

12.6 2206PC2206RK00048107 - KWADABEKA TO PINETOWN

FROM KWADABEKA A TAXI RANK, PASSING KK HOSTEL TURN LEFT INTO NORTH ROAD, TURN LEFT INTO 3RD AVENUE, JOINING DINKELMAN ROAD, TURN RIGHT INTO SHEPSTONE ROAD, TURN RIGHT INTO CROMPTON STREET, TURN RIGHT INTO UNION LANE, TURN LEFT INTO GLENUGIE ROAD JOINING MOODIE STREET, TURN LEFT INTO HILL STREET, INTO HILL STREET TAXI RANK AND RETURN WITH HILL STREET, TURN LEFT INTO MOODIE STREET JOIN STREET JOIN GLENUGIE ROAD TURN RIGHT INTO LAUTH STREET, TURN LEFT INTO CROMPTON STREET, TURN LEFT INTO SHEPSTONE ROAD TURN RIGHT INTO DINKELMAN ROAD TURN LEFT INTO NORTH ROAD, AND PROCEED TO KWA-DABEKA "A" TAXI RANK.

12.7 2206PC21004R00048108 - KWADABEKA TO DURBAN

FROM KWADABEKA A TAXI RANK, PASSING KK HOSTEL TURN LEFT INTO NORTH ROAD, TURN RIGHT INTO 3RD AVENUE JOIN DINKELMAN ROAD, JOINING OTTO VOLEK ROAD, JOIN STAPLETON ROAD, JOIN M13, JOIN N3 TURN RIGHT INTO WESTERN FREEWAY, TURN RIGHT INTO GREY STREET TURN LEFT INTO WEST STREET, TURN LEFT INTO ALIWAL STREET, TURN LEFT INTO PINE STREET, TURN RIGHT INTO RUSSEL STREET, TURN LEFT INTO LEOPOLD STREET, TO CITY MARKET, UNIVERSITY AVENUE TURN RIGHT INTO RANK NO. 231 WARWICK AVENUE AND RETURN WITH WARWICK AVENUE TURN LEFT INTO CANNONIGATE ROAD ALONG N3 OFF RAMP AND USING THE SAME ROUTE IN THE OPPOSITE DIRECTION AND PROCEED TO KWA-DABEKA "A" TAXI RANK.

12.8 2206PC2206RK00048110 - KWADABEKA TO PINETOWN

FROM KWA-DABEKA D TAXI RANK. PASSING KWA-DABEKA CLINIC TURN RIGHT INTO NORTH ROAD, TURN RIGHT INTO 3RD AVENUE JOIN DINKELMAN ROAD, TURN RIGHT INTO SHEPSTONE ROAD, TURN RIGHT CROMPTON STREET, TURN RIGHT INTO UNION LANE, TURN LEFT INTO GLENUGIE ROAD JOIN MOODIE STREET, TURN RIGHT INTO HILL STREET, INTO HILL TAXI RANK AND RETURN WITH HILL STREET, TURN LEFT INTO MOODIE STREET JOIN GLENUGIE ROAD, TURN RIGHT INTO LAUTH STREET, TURN LEFT INTO CROMPTON STREET, TURN LEFT INTO SHEPTONE ROAD, TURN RIGHT INTO DINKELMAN ROAD, TURN LEFT INTO 1ST AVENUE LEFT INTO NORTH ROAD AND PROCEED TO KWA-DABEKA "D" TAXI RANK.



LGKZNG08-2021-JUN **REGION: ALL** 

12.9 2206PC21004R00048111 - KWADABEKA D TO DURBAN

> FROM KWA-DABEKA D TAXI RANK, PASSING KWA-DABEKA CLINIC TURN RIGHT INTO NORTH ROAD TURN RIGHT INTO 3RD AVENUE JOIN DINKELMAN ROAD, JOIN OTTO VOLEK ROAD JOIN STAPLETON ROAD, TURN LEFT TO M13 JOIN WESTERN FREE WAY, TURN RIGHT INTO GREY STREET TURN LEFT INTO LEOPOLD STREET TURN LEFT INTO ALIWAL STREET TURN LEFT INTO PINE STREET, TURN RIGHT INTO RUSSEL STREET TURN LEFT INTO LEOPOLD STREET TURN RIGHT INTO CONTROL STREET TURN RIGHT INTO CONTROL STREET TURN WITH WARWICK AVENUE AND RETURN WITH WARWICK AVENUE TURN LEFT INTO CANNONGATE ROAD ALONG N3 OFF RAMP AND USING THE SAME ROUTE IN THE OPPOSITE DIRECTION AND PROCEED TO KWA-DABEKA "D" TAXI RANK.

12.10 2206PC21004R00048112 - KWADABEKA KK HOSTEL TO DURBAN

FROM KK TAXI RANK TURN LEFT INTO NORTH ROAD TURN RIGHT INTO 12TH STREET JOIN DINKELMAN ROAD OTTO VOLEK ROAD JOIN STAPLETON ROAD TURN RIGHT INTO M13 JOIN N3 TURN RIGHT INTO WESTERN FREEWAY, TURN RIGHT INTO GREY STREET TURN LEFT INTO WEST STREET TURN LEFT INTO LEOPOLD STREET, TURN LEFT INTO ALIWAY STREET TURN LEFT INTO PINE STREET, TURN RIGHT INTO RUSSEL STREET, TURN LEFT INTO LEOPOLD STREET, TO CITY MARKET, UNIVERSITY AVENUE TURN RIGHT INTO RANK NO.231/ WARWICK AVENUE AND RETURN AND RETURN WITH WARWICK AVENUE TURNING LEFT INTO CANNONGATE ROAD ALONG N3 OFF RAMP AND USING THE SAME ROUTE PROCEEDING TO KK HOSTEL TAXI RANK.

12.11 2206PB21004R00048115 - CLERMONT TO DURBAN

> FROM CLERMONT TAXI RANK TURN RIGHT INTO CLERMONT ROAD TURN LEFT INTO OTTO VOLEK ROAD JOIN STAPLETON ROAD, TURN RIGHT INTO M13 JOIN N3, WESTERN FREE WAY TURN RIGHT INTO GREY STREET TURN LEFT INTO MEST STREET TURN LEFT INTO ALIWAL STREET TURN LEFT INTO LEFT INTO MESTREET, TURN RIGHT INTO RUSSEL STREET, TURN LEFT INTO LEPOPOLD, JOIN MARKET STREET, UNIVERSITY AVENUE TURN RIGHT INTO RANK NO. 231 WARWICK AVENUE AND RETURN WITH WARWICK AVENUE TURN LEFT INTO CANNONGATE ROAD INTO N3 OFF RAMP AND USE SAME ROUTE TO CLERMONT TAXI RANK

12.12

21004R2206P900048121 - CONDITIONS
GENERAL CONDITIONS APPLICABLE TO ALL ROUTES:
1).PASSENGERS MAY BE PICKED UP AND/OR SET DOWN ONLY AT DESIGNATED TAXI RANKS OR TAXI STOPS, WHICH SHALL EXCLUDE BUS STOPS.
2) ON THE INBOUND TRIP TO DURBAN, NO PASSENGERS MAY BE PICKED UPEN ROUTE FROM ENTERING THE N3, UNTIL REACHING UNIVERSITY
AVENUE TAXI RANK NO. 231

3) ON THE TRIP TO MOLWENI WYEBANK, NO PASSENGERS MAY BE SET DOWN UNTIL REACHING M13.

3) ON THE THIP TO MOLWEN WYEBAIN, NO PASSENGERS MAY BE SET DOWN UNTIL REACHING MTS.
4) ENTRY OR RANKING ON PRIVATE PROPERTY IS NOT PERMITTED WITHOUT THE WRITTEN PERMISSION OF THE LANDLORD, A COPY OF WHICH MUST BE SUPPLIED TO THE BOARD.
5) WITHOUT HAVING ENTERED INTO AN AGREEMENT WITH OTHER OPERATORS ON A COMMON ROUTE, AS CONTEMPLATED BY SECTION 88(2) OF

5) WITHOUT HAVING ENTERED INTO AN AGREEMENT WITH OTHER OPERATORS ON A COMMON ROUTE, AS CONTEMPLATED BY SECTION 88(2) OF ACT 2000, THE PICKING UP OR SETTING OF PASSENGERS ON SUCH AGREEMENT MUST BE SUPPLIED TO THE BOARD.

6) AT RANKS, WHETHER ON-STREET OR OFF-STREET, ONLY THE TAXIS THAT CAN BE ACCOMADATED IN THE DEMARCATED AREA MAY OCCUPY THE RANK. EXCESS VEHICLES MUST HOLD ELSEWHERE.

7) PRANK PERMITS OR LETTERS OF AUTHORITY MUST BE PRODUCED IN RESPECT OF ALL RANKS IN MUNICIPAL AREAS, IN PARTICULAR MAJOR TOWNS AND CITIES AND IN PARTICULAR INTER-PROVINCIAL DESTINATIONS.

8) THE ALLOCATION OF ANY ROUTE OR PORTION OF ROUTE IS SUBJECT TO THE CONDITION THAT IT HAS BEEN APPROVED AND ALLOCATED IN GOOD FAITH AND THAT SUCH ROUTE WILL BE INVALID SHOULD IT TRANSPIRE THAT THE ROUTE OR PORTION THERE OF WILL, OR HAS CAUSED CONFLICT DUE TO IT HAVING BEEN APPROVED BASED ON INCORRECT OR FALSE INFORMATION SUPPLIED TO THE BOARD OR AS RESULT OF AN ERROR. IN SUCH INSTANCE THE OPERATING LICENCE MUST BE RETURNED TO THE BOARD FOR CORRECTION. 9) THE VEHICLE MUST BE COVERED BY MOTOR VEHICLE INSURANCE AS WELL AS PERSONAL LIABILITY INSURANCE

12.13 2206PC2206LS00050241 - KWADABEKA D TO DURBAN

FROM KWADABEKA D TAXI RANK, PASSING KWADABEKA CLINIC TURN RIGHT INTO NORTH ROAD, TURN RIGHT INTO 3RD AVENUE, JOIN DINKLEMAN ROAD, JOIN OTTO VOLEK ROAD, JOIN STAPLETON ROAD, TURN LEFT TO M13, JOIN N3, WESTERN FREE WAY, TURN RIGHT INTO GREY STREET, TURN LEFT INTO WEST STREET, TURN LEFT INTO ALIWAL STREET, TURN LEFT INTO PINE STREET, TURN RIGHT INTO RUSSEL STREET, TURN LEFT INTO LEOPOLD STREET, TURN RIGHT INTO CITY MARKET, UNIVERSITY AVENUE, TURN RIGHT INTO RANK NO. 231 WARWICK AVENUE AND RETURN WITH WARWICK AVENUE, TURN LEFT INTO CANNONGATE ROAD ALONG N3 OFF RAMP AND USING THE SAME ROUTE IN THE OPPOSITE DIRECTION AND PROCEED TO KWADABEKA D TAXI RANK.

12.14 2206PC2206LS00050243 - KK HOSTEL TO DURBAN

> FROM KK TAXI RANK TURN LEFT INTO NORTH ROAD, TURN RIGHT INTO 12TH STREET JOIN DINKELMAN ROAD JOIN OTTO VOLEK ROAD, JOIN STAPLETON ROAD, TURN RIGHT INTO M13 JOIN N3, TURN RIGHT INTO WESTERN FREEWAY, TURN RIGHT INTO GREY STREET, TURN LEFT INTO WEST STREET, TURN LEFT INTO AILWAL STREET, TURN LEFT INTO PINE STREET, TURN RIGHT INTO RUSSEL STREET, TURN LEFT INTO LEOPOLD STREET, TO CITY MARKET, UNIVERSITY AVENUE, TURN RIGHT INTO RANK NO. 231/ WARWICK AVENUE AND RETURN WITH WARWICK AVENUE TURNING LEFT INTO CANNONGATE ROAD ALONG N3 OFF RAMP AND USING THE SAME ROUTE PROCEEDING TO KK HOSTEL TAXI RANK.

12.15 2206PC2206RK00050246 - KK HOSTEL TO PINETOWN

FROM KK RANK TURN LEFT INTO NORTH ROAD, TURN RIGHT INTO 12TH STREET, JOIN DINKELMAN ROAD, TURN RIGHT INTO SHEPSTONE ROAD, TURN RIGHT INTO CROMPTON STREET, TURN RIGHT INTO UNION LANE, TURN LEFT INTO GLENUGIE ROAD, JOIN MOODIE STREET, TURN LEFT INTO HILL STREET TAXI RANK AND RETURN WITH HILL STREET, TURN LEFT INTO MOODIE STREET, JOIN GLENUGIE ROAD, TURN RIGHT INTO LATT STREET, TURN LEFT INTO STREET, TURN LEFT IN

12.16 2206LS2206RK00050252 - DURBAN TO PINETOWN

FROM RANK NO. 231 TAKING CANNONGATE ROAD OFF-RAMP, JOIN N3, TO JOIN M13 TO JOIN UNDERWOOD ROAD TURN INTO CAVERSHAME TURN LEFT INTO RAILWAY STREET TURN LEFT INTO HILL STREET AND INTO HILL STREET TAXI RANK AND RETURN ALONG THE SAME ROUTE IN REVERSE

12.17 2206LS2206P900050254 - DURBAN TO WESTVILLE PRISON

> FROM UNIVERSITY AVENUE TAXI RANK INTO WARWICK AVENUE, LEFT INTO CANNONGATE ROAD, INTO WESTERN FREEWAY (N3) LEFT INTO OFF-RAMP TO SPINE ROAD ALONG SPINE ROAD, RIGHT INTO SPINE ROAD EXT. LEADING TO THE WESTVILLE PRISON. FROM WESTVILLE PRISON TURN LEFT INTO SPINE ROAD, TURN TO N3, JOIN WESTERN FREE WAY, TURN RIGHT TO MARKET STREET, UNIVERSITY AVENUE TURN RIGHT TO RANK NO.231 WARWICK AVENUE



**REGION: ALL** 

12.18 220BGR220BGR00194094 - EMTSHEBHENI PICK UP POINTS.

PICK UP POINT ONE.

FROM EMTSHEBHENI TAXI RANK ON M25 PROCEED TO P138 LEFT TO KING BHEKUZULU ROAD, PROCEED TO NAMIBIA FROM NAMIBIA BACK TO BHEKUZULU ROAD, JOIN P138, TURN RIGHT TO M25 AND BACK EMTSHEBHENI TAXI RANK.

PICK UP POINT TWO

FROM EMTSHEBHENI TAXI RANK ON M25,STRAIGHT TO P138, LEFT TO DALMENY MAIN ROAD UNTIL EMEPHINI DAM, FROM EMEPHINI DAM BACK TO DALMENY MAIN ROAD TURN RIGHT TO P138 JOIN M25 BACK TO EMTSHEBHENI TAXI RANK.

PICK UP POINT THREE

FROM EMTSHEBHENI TAXI RANK ON M25, STRAIGHT TO P138 TURNING AT THE INTERSECTION P138 AND MOLWENI ROAD AT GWALA'S HOUSE BACK TO P138 JOIN M25 BACK TO EMTSHEBHENI TAXI RANK.

12.19 2206PC21004R00048109 - KWADABEKA A TO DURBAN

FROM KWADABEKA A TAXI RANK, PASSING KK HOSTEL TURN LEFT INTO NORTH ROAD, TURN RIGHT INTO 3RD AVENUE JOIN DINKELMAN ROAD, JOINING OTTO VOLEK ROAD, JOIN STAPLETON ROAD, JOIN M13, JOIN N3 TURN RIGHT INTO WESTERN FREEWAY, TURN RIGHT INTO GREY STREET TURN LEFT INTO HIGHT INTO WISSEL STREET, TURN LEFT INTO HIGHT INTO RIGHT INTO RANK NO. 231 WARWICK AVENUE AND RETURN WITH WARWICK AVENUE TURN LEFT INTO CANNONGATE ROAD ALONG N3 OFF RAMP AND USING THE SAME ROUTE IN THE OPPOSITE DIRECTION AND PROCEED TO KWA-DABEKA "A" TAXI RANK.

12.20 21004B2206BK00048119 - CLEBMONT TO PINETOWN

FROM CLERMONT TAXI RANK TURN RIGHT INTO CLERMONT ROAD JOIN POSSELT ROAD JOIN SHEPSTONE ROAD, TURN RIGHT INTO CROMPTON STREET, TURN RIGHT INTO UNION LANE, TURN LEFT INTO GLENUGIE ROAD JOIN MOODIE STREET, TURN RIGHT INTO HILL STREET INTO HILL STREET TAXI RANK.

RETURN

FROM HILL STREET TURN LEFT INTO MOODIE STREET JOIN GLENUGIE ROAD, TURN RIGHT INTO LAUTH STREET, TURN LEFT INTO CROMPTON STREET, TURN LEFT INTO SHEPSTONE ROAD JOIN POSSELT ROAD JOIN CLERMONT ROAD TURN RIGHT INTO NORTH ROAD TO CLERMONT TAXI

12.21 21004R2206P900048120 - CLERMONT TO WESTMEAD

FROM CLERMONT TAXI RANK TURN INTO CLERMONT ROAD JOIN POSSELT ROAD JOIN SHEPSTONE ROAD, TURN RIGHT INTO CROMPTON STREET, TURN RIGHT INTO LAUGHT STREET, TURN LEFT INTO GLENUGIE ROAD, TURN LEFT INTO OLD MAIN ROAD, JOIN RICHMOND ROAD, TURN RIGHT INTO TRAFFORD ROAD JOIN GOODWOOD ROAD, TURN LEFT INTO MAHOGANY ROAD A TO A DESIGNATED TAXI STOP AND RETURN ALONG THE SAME ROUTE TO CLERMONT TAXI RANK.

FROM CLERMONT TAXI RANK TURN RIGHT INTO CLERMONT ROAD JOIN POSSELT ROAD JOIN SHEPSTONE ROAD, TURN RIGHT INTO CROMPTON STREET, TURN RIGHT INTO LAUTH STREET, TURN LEFT INTO GLENUGIE ROAD, TURN RIGHT INTO OLD MAIN ROAD JOIN RICHMOND ROAD, TURN RIGHT INTO TRAFFORD ROAD JOIN HILLCLIMB ROAD TO MONZA TO A DESIGNATED TAXI STOP AND RETURN TO CLERMONT TAXI RANK ALONG THE SAME ROUTE.

FROM CLERMONT TAXI RANK TURN RIGHT INTO CLERMONT ROAD JOIN POSSELT ROAD SHEPSTONE ROAD, TURN RIGHT INTO CROMPTON STREET, TURN RIGHT INTO LAUTH STREET, TURN LEFT INTO GLENUGIE ROAD TURN RIGHT INTO OLD MAIN ROAD JOIN RICHMOND ROAD, TURN RIGHT INTO ALEXANDER ROAD, TURN LEFT TO MALCOLM ROAD, TURN RIGHT INTO CIRCUIT ROAD, TURN RIGHT INTO CLARK ROAD, TURN LEFT INTO ALEXANDER ROAD TO A DESIGNATED TAXI STOP AND RETURN ALONG THE SAME ROUTE TO CLERMONT TAXI RANK.

12.22 2206PC2206RK00050236 - KWADABEKA A TO PINETOWN

FROM KWADABEKA A TAXI RANK, PASSING KK HOSTEL TURN LEFT INTO NORTH ROAD, TURN LEFT INTO 3RD AVENUE JOINING DINKELMAN ROAD, TURN RIGHT INTO SHEPSTONE ROAD, TURN RIGHT INTO CROMPTON STREET, TURN RIGHT INTO UNION LANE, TURN LEFT INTO GLENUGIE ROAD JOINING MOODIE STREET, TURN LEFT INTO HILL STREET, INTO HILL STREET TAXI RANK AND RETURN WITH HILL STREET, TURN LEFT INTO MOODIE STREET JOIN GLENUGIE ROAD TURN RIGHT INTO LAUTH STREET, TURN LEFT INTO CROMPTON STREET, TURN LEFT INTO SHEPSTONE ROAD TURN RIGHT INTO DINKELMAN ROAD TURN LEFT INTO NORTH ROAD, AND PROCEED TO KWA-DABEKA A TAXI RANK.

12.23 2206PC2206RK00050238 - KWADABEKA D TO PINETOWN

FROM KWA DABEKA, D TAXI RANK, PASSING KWA- DABEKA CLINIC TURN RIGHT INTO NORTH ROAD, TURN RIGHT INTO 3RD AVENUE JOIN DINKELMAN ROAD, TURN RIGHT INTO SHEPSTONE ROAD, TURN RIGHT INTO CROMPTON STREET, TURN RIGHT INTO UNION LANE, TURN LEFT INTO GLENUGIE ROAD JOIN MOODIE STREET, TURN RIGHT INTO HILL STREET, INTO MOODIE STREET, TURN RIGHT INTO MOODIE STREET TO THE TORD TO THE TORD

12.24 2206PC2206RK00050247 - KK HOSTEL TO WESTMEAD

FROM KK TAXI RANK TURN LEFT INTO NORTH ROAD, TURN RIGHT INTO 12TH STREET, JOIN DINKELMAN ROAD, TURN RIGHT INTO SHEPSTONE ROAD, TURN LEFT INTO CROMPTON STREET, TURN RIGHT INTO LAUTH STREET, TURN LEFT INTO GLENUGIE ROAD, TURN RIGHT INTO OLD MAIN ROAD, RICHMOND ROAD, TURN RIGHT INTO THAFFORD STREET, JOIN GOODWOOD ROAD, TURN LEFT INTO MAHOGANY ROAD TO A DESIGNATED TAXI STOP AND RETURN ALONG THE SAME ROUTE TO KK TAXI RANK.

FROM KK TAXI RANK TURN LEFT INTO NORTH ROAD, TURN RIGHT INTO 12TH STREET JOIN DINKELMAN ROAD, TURN RIGHT INTO SHEPSTONE ROAD, TURN RIGHT INTO CROMPTON STREET, TURN RIGHT INTO LAUGHT STREET, TURN LEFT INTO GLENUGIE ROAD, TURN RIGHT INTO OLD MAIN ROAD, RICHMOND ROAD, TURN RIGHT INTO TRAFFORD STREET JOIN HILLCLIMB ROAD, TO MONZA ROAD TO A DESIGNATED TAXI STOP, AND RETURN ALONG THE SAME ROUTE TO KK TAXI RANK.

FROM KK TAXI RANK TURN LEFT INTO NORTH ROAD, TURN RIGHT INTO 3RD AVENUE JOIN DINKELMAN
ROAD, TURN RIGHT INTO SHEPSTONE ROAD, TURN RIGHT INTO CROMPTON STREET, TURN RIGHT INTO LAUGHT ROAD, TURN LEFT INTO GLENUGIE
ROAD, TURN RIGHT INTO OLD MAIN ROAD, RICHMOND ROAD, TURN RIGHT INTO ALEXANDER ROAD, TURN LEFT INTO MALCOM ROAD, TURN RIGHT
INTO CIRCUIT ROAD, TURN RIGHT INTO CLARK ROAD, TURN LEFT UNTO ALEXANDER ROAD TO A DESIGNATED TAXI STOP, AND RETURN ALONG THE
SAME ROUTE TO KK TAXI RANK.



LGKZNG08-2021-JUN **REGION: ALL** 

2206LS2207GY10053385 - DURBAN TO NQUTU FROM UNIVERSITY PARK TAXI RANK NO. 233 IN DURBAN, TURN RIGHT TO WILLS ROAD, TURN LEFT TO WARWICK AVENUE, TURN LEFT TO CANNONGATE ROAD, RIGHT N3, RIGHT TO N2 STANGER, OFF RAMP TO DOKODWENI ON R66, TURN LEFT TO MELMOTH ON R34, TURN LEFT TO R68 TO BABANANGO, PROCEED TO NQUTU, OFFLOAD AT NQUTU TAXI RANK AND RETURN TO

OUTBOUND
RETURN TO DURBAN, PASS MELMOTH AND ESHOWE, DROPPING OFF PASSENGERS, PROCEED ON R66 TOWARDS DOKODWENI, TURN RIGHT TO
R102, PASS MANDENI, STANGER, MAY DROP OFF PASSENGERS, BACK TO R66, TURN RIGHT TO N2, PROCEED AND TURN LEFT P445, RIGHT M4, PASS
BALLITO TOWARDS DURBAN NORTH, GO THROUGH M4 TO STANGER STREET INTO PRINCE ALFRED STREET, TURN RIGHT TO ORDINANCE ROAD,
PROCEED TO LEOPOLD STREET, TURN LEFT TO MARKET ROAD, RIGHT INTO A SERVICE ROAD, BEHIND ENGLISH MARKET, RIGHT AGAIN INTO A
SERVICE ROAD INTO UNIVERSITY AVENUE, TURN RIGHT INTO UNIVERSITY PARK TAXI RANK IN DURBAN



REGION: ALL

1)	Application Number: APP0130005	2)	Gazette Number: LGKZNG08-2021-JUN
'	Applicant: PS FAKUDE	•	
3)	ID NO. 9111135716088 Association: MASIBAMBISANE TAXI OWNERS ASSOCIATION	4)	Applicant Address: PO BOX 58 MKUZE
5)	Existing Licence Holder: VE FAKUDE ID NO. 5003205459083	6)	3965 Existing Licence Holder Address: P.O. BOX 58 MKUZE
			KWAZULU-NATAL 3965
7)	Type of application: DECEASED TRANSFER	8)	Operating Licence Number: LGKZN0603000561
9)	Vehicle Type: MINIBUS	10)	1 X 15 (SEATED) + 0 (STANDING)
11)	Region: UMKHANYAKUDE		
12.1	22077Z22077Z00050662 - MKUZE TO EKUHLEHLENI		
	FROM MKUZE TAXI RANK TO EKUHLEHLENI MKUZE N2 TURN RIGHT P522 EKUHLEHLENI CLINIC AND PICK AND DROP ON THE SAME ROUTES.	BHAMBAN	ANA TURN LEFT P443 TO D 1841 TURN LEFT TO D1911
12.2	22077Z22077Z00050663 - MKUZE TO MANYISENI		
	FROM MKUZE TO MANYISENI CLINIC MKUZE N2 TURN RIGHT BHAMBANAN SAME ROUTES PICK AND DROP	NA TURN L	EFT P443 TO D1841 TO MANYISENI CLINIC AND RETURN TO THE
12.3	22077Z22079O00050664 - MKUZE TO INGWAVUMA		
	FROM MKUZE TAXI RANK TO INGWAVUMA MKUZE N2 TURN RIGHT P522 B DROP ON THE SAME ROUTES .MKUZE TO INGWAVUMA MKUZE N2 RIGHT ON THE SAME ROUTES.		
12.4	22077Z22079O00050665 - MKUZE TO INGWAVUMA		
	FROM MKUZE TAXI RANK TO INGWAVUMA MKUZE N2 TURN RIGHT P522 T DROP ON THE SAME ROUTES.	URN LEFT	D 850 TURN LEFT D1837 TO INGWAVUMA AND RETURN PICK AND
12.5	22077Z22077Z00050666 - MKUZE TO NDUMO		
	FROM MKUZE TAXI RANK TO NDUMO TOWN MKUZE N2 RIGHT P522 BHAM TO THE SAME ROUTES PICK AND DROP.	IBANANA T	URN RIGHT P443 TURN LRFT P435 TO NDUMO AND RETURN BACK
12.6	22077Z22077Z00050667 - MKUZE TO HLUHLUWE		
	FROM MKUZE TAXI RANK TO HLUHLUWE MKUZE N2 TURN LEFT TO HLUH ROUTES.	LUWE AND	RETURN PICK AND DROP TO MKUZE TAXI RANK AND SAME
12.7	22077Z22077Z00050668 - MKUZE TO MTUBATUBA FROM MKUZE TAXI RANK TO MTUBATUBA MKUZE TAXI RANK EAGLE TO N2 TURN R102 TO MTUBATUBA AND RETURN PICK AND DROP TO MKUZE TAXI RANK AND SAME ROUTES.		
12.8	2100DX2100DX00050601 - MKUZE TO MBAZWANE		
	FROM MKUZE TAXI RANK INTO P2-8 TURN RIGHT P236 TURN RIGHT P444 TURN RIGHT TO P444 TO MBAZWANE AND RETURN BACK PICK AND DROP ON THE SAME ROUTES.		
12.9	22077Z22077Z00050620 - MKUZE TO MSELENI FROM MKUZE TAXI RANK TO MSELENI MKUZE P2-8 TURN RIGHT P236,TURN RIGHT P444 TO MSELENI D 1885 AND RETURN BACK PICK AND DROP ON THE SAME ROUTES.		
12.10	22077Z22077Z00050622 - MKUZE TO KWAJOBE		
	FROM MKUZE TAXI RANK INTO P2-8 TURN RIGHT P236 TURN RIGHT P444	TURN RIG	HT D820 TO KWAJOBE AND RETURN BACK AND DROP.
12.11			
	FROM MKUZE TAXI RANK TO EMPANGENI MKUZE TAXI RANK EAGLE TO N PICK AND DROP TO MKUZE TAXI RANK AND SAME ROUTES.	12 R34 EMF	PANGENI STATION AND EMPANGENI TO NKWALINI P393 RETURN
12.12	22077Z22077Z00050670 - MKUZE TO KWANGWANASE		
	FROM MKUZE TAXI RANK TO KWANGWANASE, MKUZE N2 TURN RIGHT PS AND DROP ON THE ROUTES.	522 BHAME	NANANA TURN RIGHT TO KWANGWANASE AND RETURN BACK PICK
12.13	22077Z22077Z00050671 - MKUZE TO JOZINI		
	FROM MKUZE TAXI RANK TO JOZINI MKUZE P2-8 TURN RIGHT P236 TURN LEFT P449 TURN LEFT P522 TO JOZINI TOWN RETURN BACK PICK AND DROI ON THE SAME ROUTES.		
12.14	2100DX2206YH10129557 - MKUZE TO MANGQUNGUBEZANA		
	FROM MKUZE TAXI RANK TO MANGQUNGUBEZANA TURN LEFT KLEBE RC LEFT TO D 1887 PICK AND DROP AND RETURN TO THE SAME ROUTE.	DAD EAGLE	E AVE TURN LEFT TO KINGFISHER ROAD TURN LEFT TO P/8 TURN
12.15	2100DX2100DX00140232 - MKUZE TO MANABA FROM MKUZE TAXI RANK, TURN LEFT KLEBE ROAD, TURN RIGHT EAGLE TO P444, TURN LEFT D1882, PICK AND DROP AND RETURN ON THE SAME		LEFT KINGFISHER, TURN LEFT P2-8 TURN TO P236, TURN RIGHT
12.16	2100DX2100DX00140234 - MKUZE TO EKUKHANYENI	· · · · · · · · · · · · · · · · · · ·	
	FROM MKUZE TAXI RANK, TURN LEFT KLEBE ROAD, TURN RIGHT EAGLE. LEFT P443 TO BHAMBANANA, TURN RIGHT P443D1842, PICK AND DROP A		



# GAZETTE LGKZNG08-2021-JUN REGION: ALL

<b>12.17</b> 2100	0DX1205D010140236 - MKUZE TO GERMISTON
FRO	OM MKUZE TAXI RANK, TURN LEFT KLEBE ROAD, TURN RIGHT EAGLE AVE, TURN RIGHT KINGFISHER, TURN RIGHT STRAIGHT TO PONGOLA, PIET TIEF. ERMELO TURN RIGHT R23. TURN LEFT MURRAY STREET R29 TO BETHAL. TRICHARD. KINROSS. LEANDRA R51 PAUL KRUGER. HOUFWEG
	RN LEFT TO VOORTREKKER, TO BENONI RANK TURN LEFT TO R21, OR R17 TO GERMISTON TAXI RANK AND RETURN ON THE SAME.
<b>12.18</b> 2100	00DX2100DX00140237 - MKUZE TO NQUTSHINI
D67	UZE TAXI RANK TO NQUTSHINI TURN LEFT KLEBE, TURN RIGHT EAGLE AVE, TURN RIGHT KINGFISHER, TURN LEFT N2 TURN, R22 TURN RIGHT 75, PICK AND DROP AND RETURN ON THE SAME ROUTE
FRO	00DX2100M110140238 - MKUZE TO VRYHEID OM MKUZE TAXI RANK, TURN LEFT KLEBE ROAD, TURN EAGLE AVE, TURN RIGHT N2, TURN LEFT R69, TURN LEFT R66,TURN RIGHT TO TAXI RANK D RETURN ON THE SAME ROUTE.
FRO	10DX2100DX00140242 - MKUZE TO EKUHLEHLENI OM MKUZE TAXI RANK TO EKUHLEHLENI MKUZE N2, TURN RIGHT P522, BHAMBANANA TURN P443 TO D1841 TURN LEFT TO D1911, EKUHLEHLENI NIC AND PICK AND DROP OFF ON THE SAME ROUTES.
<b>12.21</b> 2100	00DX21004R10140243 - MKUZE TO DURBAN
SHA	OM MKUZE TAXI RANK TURN RIGHT EAGLE ROAD, TURN LEFT N2, TURN RIGHT TO EMPANGENI, MTHUNZINI, GINGINDLOVU, STANGER, UMHLALI, AKASKRAAL, TONGAAT, VERULAM, MOUNT EDGECOMBE, AVOCA TO DURBAN AND RETURN
FRO STR TO E	)0DX61009S10140245 - MKUZE RURAL TO KLERKSDORP OM APPRPOVED TAXI RANK IN MKUZE, TURN LEFT KLEBE ROAD, TURN RIGHT EAGLE ROAD, TO RIGHT TO KINGFISHER, TURN RIGHT N2, RAIGHT TO PONGOLO, PIET-RETIEF, ERMELO TURN RIGHT TO R23, TURN LEFT TO R21, TURN RIGHT TO R11, TURN LEFT TO MURRAY STREET, R29 BETHAL, TURN LEFT TO R29, TRIOCHARD, KINROSE ALENDRA TURN LEFT TO R50, TURN RIGHT TO N17, TURN LEFT TO N3, TURN LEFT TO N12, RN LEFT TO ANDERSON.
FRO	10DX7100MF10129538 - MKUZE TO NONGOMA OM MKUZE TAXI RANK TO NONGOMA TURN LEFT TO KLEBE ROAD TURN RIGHT TO EAGLE AVE TURN RIGHT TO KINGFISHER ROAD CROSS N2 R618 IRN RIGHT TO R66 TO NONGOMA PICK AND DROP AND RETURN TO THE SAME ROUTE.
FRO	0DX11008Z10129551 - MKUZE TO ULUNDI OM MKUZE TAXI RANK TO ULUNDI TURN LEFT TO KLEBE ROAD, TURN RIGHT TO EAGLE AVE, TURN RIGHT TO KINGFISHER CROSS N2 TO R618 RN RIGHT TO R66 TO ULUNDI, PICK AND DROP AND RETURN TO THE SAME ROUTE.
<b>12.25</b> 2100	0DX11008Z10129553 - MKUZE TO HLABISA
LEF	OM MKUZE TAXI RANK TO HLABISA TAXI RANK TURN LEFT KLEBE ROAD TURN RIGHT TO EAGLE AVE TURN RIGHT TO KINGFISHER ROAD TURN TT TO N2 TURN RIGHT TO P450 TURN LEFT TO P470 TURN LEFT TO P235/2 TURN RIGHT TO HLABISA TAXI RANK PICK AND DROP AND RETURN TO E SAME ROUTE.
FRO	0DX21004R10129555 - MKUZE TO MASHAVANE OM MKUZE TAXI RANK TO MASHAVANE TURN LEFT TO KLEBE ROAD TURN RIGHT TO EAGLE AVE TURN RIGHT TO KINGFISHER TURN RIGHT TO N2 RN RIGHT TO P522 TURN LEFT TO P522 TURN LEFT TO P443 TURN RIGHT D 1842 PICK AND DROP AND RETURN TO THE SAME ROUTE.
FRO	10DX61009S10129556 - MKUZE TO NDONSA OM MKUZE TAXI RANK TO NDONSA TURN LEFT TO KLEBE ROAD TURN RIGHT TO EAGLE AVE TURN RIGHT TO KINGFISHER ROAD TURN RIGHT TO TURN RIGHT TO P522 TURN RIGHT TO P449 PICK AND DROP AND RETURN TO THE SAE ROUTE.
<b>12.28</b> 2100	0DX2100DX00140224 - MKUZE TO BIVA
	OM MKUZE TAXI RANK TO BIVA TURN LEFT KLEBE ROAD TURN RIGHT EAGLE AVE TURN RIGHT KINGFISHER TURN RIGHT N2 TURN RIGHT P522 RN P522 TURN P449 TURN LEFT D9 TURN RIGHT D21 STRAIGHT TO BIVA PICK & DROP AND RETURN ON THE SAME ROUTE.
FRO	10DX2100DX00140225 - MKUZE TO GOLELA OM MKUZE TAXI RANK TO GOLELA TURN LEFT KLEBE ROAD, TURN RIGHT TO EAGLE TURN AVE, TURN RIGHT TO KINGFISHER, TURN RIGHT N2, RN RIGHT TO GOLELA PICK AND DROP OFF AND RETURN ON THE SAME ROUTE.
FRO	10DX2100JU10140226 - MKUZE TO STANGER OM MKUZE TAXI RANK TO STANGER TURN LEFT KLEBE ROAD TURN RIGHT EAGLE AVE TURN RIGHT KINGFISHER TURN LEFT N2 TURN RIGHT R102 IMPANGENI, MTUNZINI, GINGINDLOVU, MANDENI TO MANDENI TO STANGER TAXI RANK AND RETURN ON THE SAME ROUTE.
<b>12.31</b> 2100	0DX2100DX00140227 - MKUZE TO MABUYAKHULU
	OM MKUZE TAXI RANK, TURN LEFT KLEBE ROAD, TURN RIGHT EAGLE AVE TURN, RIGHT KINGFISHER TURN RIGHT, N2 TURN RIGHT P522, TURN FT P443 TO MABUYAKHULU AND RETURN ON THE SAME ROUTE.
<b>12.32</b> 2100	00DX2100DX00140229 - MKUZE TO MABIBI
P44	OM MKUZE TAXI RANK, TURN LEFT KLEBE ROAD TURN RIGHT EAGLE AVE, TURN LEFT KINGFISHER TO P2-8, TURN RIGHT TO P23 TURN RIGHT TO 14 TURN LEFT TO R22 TURN RIGHT TO D1850 TO MABIBI PICK AND DROP AND RETURN ON THE SAME ROUTE.
FRO	)IODX2100DX00140230 - MKUZE TO EBUHLENI OM MKUZE TAXI RANK TO EBUHLENI TURN LEFT KLEBE ROAD TURN RIGHT EAGLEAVE TURN RIGHT KINGFISHER CROSS N2 TO R618 TURN LEFT 30 TURN RIGHT TOD240 TURN RIGHT D1812 PICK AND DROP AND RETURN ON THE SAME ROUTE.
FRC STR	0DX7100MF10140247 - MKUZE RURAL TO WELKOM OM APPROVED TAXI RANK IN MKUZE TO WELKOM, TURN LEFT KLEBE ROAD, TURN EAGLE ROAD, TURN RIGHT TO R11, TURN LEFT TO MURRAY REET R29, BETHAL TRICHARD KINROSS, ALENDRA, DEVON, SPRING N17 TURN LEFT TO N3, TURN LEFT TO N12 CARLTONVILLE, POTCHEFSTROOM WELKOM RANK AND RETURN.
<b>12.35</b> 2100	00DX11008Z10140246 - NDUMO TO JOHANNESBURG
NKC BET LEF TUR	RN LEFT TO P443, TURN RIGHT TO D 1841 MANYISENI STRAIGHT TURN LEFT TO P443, TURN BHAMBANANA, TURN RIGHT P522 TO JOZINI ONKONI, TURN RIGHT TO N2 PONGOLA, PIET EMELO TURN RIGHT TO R23, TURN RIGHT TO R23, TURN LEFT TO MURRAY STREET, R29 TO THAL,TRICHARD, KINROSE DEVON SPRINGS, TURN RIGHT R51, PAUL KRUGER HOOFWEG, TURN LEFT TO VOORTREKKER TO BENONI RANK, TURN FT TO R21 TO BOKSBURG TURN RIGHT TO R29, OR N17 TO GERMANY TAXI RANK, TURN TO LEFT PLANTATION STREET M2 TO JOHANNESBURG, RN LEFT RISSIK AND TURN RIGHT TO DEVILLIERS TO PARK CITY AND RETURN,OR TURN TO JOE SLOVO TURN LEFT TO WOLMARANE TURN LEFT HARRISON TURN LEFT TO DEVILLIERS TO PARK CITY AND RETURN.
<b>12.36</b> 2207	077Z1205GJ10054689 - MKHUZE TO CARLTONVILLE
	OM MKUZE TURN LEFT KELBE ROAD TURN RIGHT EAGLE ROAD TO RIGHT TO KINGFISH ROADTURN RIGHT N2 STRAIGHT TO PONGOLA, PIET TIEF ERMELO, TURN RIGHT EAGLE ROAD TO RIGHT TO KINGFISHER TURN RIGHT TO R23 TURN LEFT TO R21.



LGKZNG08-2021-JUN REGION: ALL

| 12.37 | 22077Z1205GJ10054691 - MKUZE TO JOHANNESBURG

FROM APPROVED TAXI RANK IN MKUZE TURN LEFT KLEBE ROAD TURN RIGHT EAGLE ROAD TURN RIGHT TO KINGFISHER TURN TO N2 STRAIGHT TO PONGOLA, PIET RETIEF, EMELO TURN RIGHT R23 TURN LEFT R21 TURN RIGHT R11 TURN LEFT MURRAY STREET R22 TO BETHAL, TURN LEFT R29 TRIOCHARD KINROS ALENDRA, AND SPRINGS N17 TURN RIGHT VYFDELAAN R29, TURN RIGHT R51 PAUL KRUGER HOOFWEG TURN, LEFT TO BENONI R29 TURN LEFT TO VOORTREKKER STRAIGHT TO BENONI TAXI RANK TURN, TO PIANTATION STREET M2, TURN LEFT TO RISSIK TURN RIGHT DIVILLERS TO PARK CITY IN JOHANNESBURG OR TURN LEFT JEOXLOVO, TURN LEFT TO WOLMARNE AND TURN LEFT HARRISION TO DEVILLERS TO PARK CITY IN JOHANNESBURG AND RETURN.



LGKZNG08-2021-JUN REGION: ALL

1)	Application Number: APP0130006	2)	Gazette Number: LGKZNG08-2021-JUN	
3)	Applicant: PS FAKUDE ID NO. 9111135716088 Association: MASIBAMBISANE TAXI OWNERS ASSOCIATION	4)	Applicant Address: PO BOX 58 MKUZE 3965	
5)	Existing Licence Holder: VE FAKUDE ID NO. 5003205459083	6)	Existing Licence Holder Address: P.O. BOX 58 MKUZE KWAZULU-NATAL 3965	
7)	Type of application: DECEASED TRANSFER	8)	Operating Licence Number: LGKZN0603000125	
9)	Vehicle Type: MINIBUS	10)	1 X 15 (SEATED) + 0 (STANDING)	
11)	Region: UMKHANYAKUDE			
12.1	22077Z22077Z00050662 - MKUZE TO EKUHLEHLENI			
	FROM MKUZE TAXI RANK TO EKUHLEHLENI MKUZE N2 TURN RIGHT P522 E EKUHLEHLENI CLINIC AND PICK AND DROP ON THE SAME ROUTES.	BHAMBAN	IANA TURN LEFT P443 TO D 1841 TURN LEFT TO D1911	
12.2	22077Z22079O00050665 - MKUZE TO INGWAVUMA			
	FROM MKUZE TAXI RANK TO INGWAVUMA MKUZE N2 TURN RIGHT P522 TUROP ON THE SAME ROUTES.	JRN LEFT	D 850 TURN LEFT D1837 TO INGWAVUMA AND RETURN PICK AND	
12.3	22077Z22077Z00050666 - MKUZE TO NDUMO			
	FROM MKUZE TAXI RANK TO NDUMO TOWN MKUZE N2 RIGHT P522 BHAME TO THE SAME ROUTES PICK AND DROP.	BANANA <sup>-</sup>	TURN RIGHT P443 TURN LRFT P435 TO NDUMO AND RETURN BACK	
12.4	22077Z22077Z00050667 - MKUZE TO HLUHLUWE			
	FROM MKUZE TAXI RANK TO HLUHLUWE MKUZE N2 TURN LEFT TO HLUHL ROUTES.	UWE ANI	D RETURN PICK AND DROP TO MKUZE TAXI RANK AND SAME	
12.5	22077Z22077Z00550668 - MKUZE TO MTUBATUBA FROM MKUZE TAXI RANK TO MTUBATUBA MKUZE TAXI RANK EAGLE TO N RANK AND SAME ROUTES.	2 TURN F	1102 TO MTUBATUBA AND RETURN PICK AND DROP TO MKUZE TAXI	
12.6	2100DX2100DX00050601 - MKUZE TO MBAZWANE			
	FROM MKUZE TAXI RANK INTO P2-8 TURN RIGHT P236 TURN RIGHT P444 TURN RIGHT TO P444 TO MBAZWANE AND RETURN BACK PICK AND DROP ON THE SAME ROUTES.			
12.7	22077Z22077Z00050620 - MKUZE TO MSELENI FROM MKUZE TAXI RANK TO MSELENI MKUZE P2-8 TURN RIGHT P236,TURN RIGHT P444 TO MSELENI D 1885 AND RETURN BACK PICK AND DROP ON THE SAME ROUTES.			
12.8	22077Z22077Z00050622 - MKUZE TO KWAJOBE			
	FROM MKUZE TAXI RANK INTO P2-8 TURN RIGHT P236 TURN RIGHT P444 TURN RIGHT D820 TO KWAJOBE AND RETURN BACK AND DROP.			
12.9	22077Z22077Z00050669 - MKUZE TO EMPANGENI			
	FROM MKUZE TAXI RANK TO EMPANGENI MKUZE TAXI RANK EAGLE TO N2 PICK AND DROP TO MKUZE TAXI RANK AND SAME ROUTES.	FROM MKUZE TAXI RANK TO EMPANGENI MKUZE TAXI RANK EAGLE TO N2 R34 EMPANGENI STATION AND EMPANGENI TO NKWALINI P393 RETURN PICK AND DROP TO MKUZE TAXI RANK AND SAME ROUTES.		
12.10	22077Z22077Z00050670 - MKUZE TO KWANGWANASE			
	FROM MKUZE TAXI RANK TO KWANGWANASE, MKUZE N2 TURN RIGHT P522 BHAMBANANA TURN RIGHT TO KWANGWANASE AND RETURN BACK PICK AND DROP ON THE ROUTES.			
12.11	22077Z22077Z00050671 - MKUZE TO JOZINI			
	FROM MKUZE TAXI RANK TO JOZINI MKUZE P2-8 TURN RIGHT P236 TURN LON THE SAME ROUTES.	EFT P44	9 TURN LEFT P522 TO JOZINI TOWN RETURN BACK PICK AND DROP	
12.12	2100DX2206YH10129557 - MKUZE TO MANGQUNGUBEZANA			
L	FROM MKUZE TAXI RANK TO MANGQUNGUBEZANA TURN LEFT KLEBE ROLLEFT TO D 1887 PICK AND DROP AND RETURN TO THE SAME ROUTE.	AD EAGL	E AVE TURN LEFT TO KINGFISHER ROAD TURN LEFT TO P/8 TURN	
12.13	2100DX2100DX00140234 - MKUZE TO EKUKHANYENI			
	FROM MKUZE TAXI RANK, TURN LEFT KLEBE ROAD, TURN RIGHT EAGLE AVE, TURN RIGHT KINGFISHER, TURN RIGHT N2 TURN RIGHT P522, TURN LEFT P443 TO BHAMBANANA, TURN RIGHT P443D1842, PICK AND DROP AND RETURN ON THE SAME ROUTE.			
12.14	2100DX2100M110140238 - MKUZE TO VRYHEID FROM MKUZE TAXI RANK, TURN LEFT KLEBE ROAD, TURN EAGLE AVE, TURN RIGHT N2, TURN LEFT R69, TURN LEFT R66,TURN RIGHT TO TAXI RANK AND RETURN ON THE SAME ROUTE.			
12.15	2100DX21004R10140243 - MKUZE TO DURBAN			
		FROM MKUZE TAXI RANK TURN RIGHT EAGLE ROAD, TURN LEFT N2, TURN RIGHT TO EMPANGENI, MTHUNZINI, GINGINDLOVU, STANGER, UMHLALI, SHAKASKRAAL, TONGAAT, VERULAM, MOUNT EDGECOMBE, AVOCA TO DURBAN AND RETURN		
12.16	2100DX61009S10140245 - MKUZE RURAL TO KLERKSDORP FROM APPRPOVED TAXI RANK IN MKUZE, TURN LEFT KLEBE ROAD, TURN RIGHT EAGLE ROAD, TO RIGHT TO KINGFISHER, TURN RIGHT N2, STRAIGHT TO PONGOLO, PIET-RETIEF, ERMELO TURN RIGHT TO R23, TURN LEFT TO R21, TURN RIGHT TO R11, TURN LEFT TO MURRAY STREET, R29 TO BETHAL, TURN LEFT TO R29, TRIOCHARD, KINROSE ALENDRA TURN LEFT TO R50, TURN RIGHT TO N17, TURN LEFT TO N3, TURN LEFT TO N12, TURN LEFT TO ANDERSON.			
12.17	2100DX11008Z10129551 - MKUZE TO ULUNDI FROM MKUZE TAXI RANK TO ULUNDI TURN LEFT TO KLEBE ROAD, TURN F TURN RIGHT TO R66 TO ULUNDI, PICK AND DROP AND RETURN TO THE SA			



# GAZETTE LGKZNG08-2021-JUN REGION: ALL

12.18	2100DX11008Z10129553 - MKUZE TO HLABISA
	FROM MKUZE TAXI RANK TO HLABISA TAXI RANK TURN LEFT KLEBE ROAD TURN RIGHT TO EAGLE AVE TURN RIGHT TO KINGFISHER ROAD TURN LEFT TO N2 TURN RIGHT TO P450 TURN LEFT TO P470 TURN LEFT TO P235/2 TURN RIGHT TO HLABISA TAXI RANK PICK AND DROP AND RETURN TO THE SAME ROUTE.
12.19	2100DX21004R10129555 - MKUZE TO MASHAVANE FROM MKUZE TAXI RANK TO MASHAVANE TURN LEFT TO KLEBE ROAD TURN RIGHT TO EAGLE AVE TURN RIGHT TO KINGFISHER TURN RIGHT TO N2 TURN RIGHT TO P522 TURN LEFT TO P522 TURN LEFT TO P443 TURN RIGHT D 1842 PICK AND DROP AND RETURN TO THE SAME ROUTE.
12.20	2100DX61009S10129556 - MKUZE TO NDONSA FROM MKUZE TAXI RANK TO NDONSA TURN LEFT TO KLEBE ROAD TURN RIGHT TO EAGLE AVE TURN RIGHT TO KINGFISHER ROAD TURN RIGHT TO N2 TURN RIGHT TO P522 TURN RIGHT TO P449 PICK AND DROP AND RETURN TO THE SAE ROUTE.
12.21	2100DX2100DX00140225 - MKUZE TO GOLELA FROM MKUZE TAXI RANK TO GOLELA TURN LEFT KLEBE ROAD, TURN RIGHT TO EAGLE TURN AVE, TURN RIGHT TO KINGFISHER, TURN RIGHT N2, TURN RIGHT TO GOLELA PICK AND DROP OFF AND RETURN ON THE SAME ROUTE.
12.22	2100DX2100JU10140226 - MKUZE TO STANGER FROM MKUZE TAXI RANK TO STANGER TURN LEFT KLEBE ROAD TURN RIGHT EAGLE AVE TURN RIGHT KINGFISHER TURN LEFT N2 TURN RIGHT R102 A EMPANGENI, MTUNZINI, GINGINDLOVU, MANDENI TO MANDENI TO STANGER TAXI RANK AND RETURN ON THE SAME ROUTE.
12.23	2100DX2100DX00140227 - MKUZE TO MABUYAKHULU
	FROM MKUZE TAXI RANK, TURN LEFT KLEBE ROAD, TURN RIGHT EAGLE AVE TURN, RIGHT KINGFISHER TURN RIGHT, N2 TURN RIGHT P522, TURN LEFT P443 TO MABUYAKHULU AND RETURN ON THE SAME ROUTE.
12.24	2100DX5100KO10140231 - MKUZE TO THABAZIMBI FROM MKUZE TAXI RANK TAXI RANK, TURN LEFT KLEBE ROAD, TURN RIGHT EAGLE AVE, TURN RIGHT KINGFISHER, TURN RIGHT N2. JOIN N17 TURN RIGHT BETHAL R545 TURN LEFT N4 TURN RIGHT N1 TURN LEFT N4 TURNRIGHT R511 TURN R510 TURN RIGHT ELAND STREET, TURN LEFT TO VANDELJIL, TURN RIGHT TO THABAZIMBI TAXI RANK AND RETURN ON THE SAME ROUTE FROM MKUZE TAXI TO PRETORIA TAXI RANK, TURN LEFT KLEBE ROAD, TURN RIGHT EAGLE AVE, TURN RIGHT KINGFISHER, TURN RIGHT N2 JOIN N17 R545, TURN LEFT N4 JOIN M2 TURN RIGHT VENDEN STREET, TURN RIGHT TURN RIGHT IN PRETORIA TAXI RANK AND RETURN ON THE SAME ROUTE.
12.25	2100DX7100MF10140247 - MKUZE RURAL TO WELKOM FROM APPROVED TAXI RANK IN MKUZE TO WELKOM, TURN LEFT KLEBE ROAD, TURN EAGLE ROAD, TURN RIGHT TO R11, TURN LEFT TO MURRAY STREET R29, BETHAL TRICHARD KINROSS, ALENDRA, DEVON, SPRING N17 TURN LEFT TO N3, TURN LEFT TO N12 CARLTONVILLE, POTCHEFSTROOM TO WELKOM RANK AND RETURN.
12.26	2100DX11008Z10140246 - NDUMO TO JOHANNESBURG
	TURN LEFT TO P443, TURN RIGHT TO D 1841 MANYISENI STRAIGHT TURN LEFT TO P443, TURN BHAMBANANA, TURN RIGHT P522 TO JOZINI NKONKONI, TURN RIGHT TO N2 PONGOLA, PIET EMELO TURN RIGHT TO R23, TURN RIGHT TO R23, TURN LEFT TO MURRAY STREET, R29 TO BETHAL, TRICHARD, KINROSE DEVON SPRINGS, TURN RIGHT R51, PAUL KRUGER HOOFWEG, TURN LEFT TO VOORTREKKER TO BENONI RANK, TURN LEFT TO R21 TO BOKSBURG TURN RIGHT TO R29, OR N17 TO GERMANY TAXI RANK, TURN TO LEFT PLANTATION STREET M2 TO JOHANNESBURG, TURN LEFT RISSIK AND TURN RIGHT TO DEVILLIERS TO PARK CITY AND RETURN,OR TURN TO JOE SLOVO TURN LEFT TO WOLMARANE TURN LEFT TO HARRISON TURN LEFT TO DEVILLIERS TO PARK CITY AND RETURN.
12.27	22077Z1205GJ10054689 - MKHUZE TO CARLTONVILLE
	FROM MKUZE TURN LEFT KELBE ROAD TURN RIGHT EAGLE ROAD TO RIGHT TO KINGFISH ROADTURN RIGHT N2 STRAIGHT TO PONGOLA, PIET RETIEF ERMELO, TURN RIGHT EAGLE ROAD TO RIGHT TO KINGFISHER TURN RIGHT TO R23 TURN LEFT TO R21.
12.28	22077Z1205GJ10054691 - MKUZE TO JOHANNESBURG
	FROM APPROVED TAXI RANK IN MKUZE TURN LEFT KLEBE ROAD TURN RIGHT EAGLE ROAD TURN RIGHT TO KINGFISHER TURN TO N2 STRAIGHT TO PONGOLA, PIET RETIEF, EMELO TURN RIGHT R23 TURN LEFT R21 TURN RIGHT R11 TURN LEFT MURRAY STREET R29 TO BETHAL, TURN LEFT R29 TRIOCHARD KINROS ALENDRA, AND SPRINGS N17 TURN RIGHT VYFDELAAN R29, TURN RIGHT R51 PAUL KRUGER HOOFWEG TURN, LEFT TO BENONI R29 TURN LEFT TO VOORTREKKER STRAIGHT TO BENONI TAXI RANK TURN, TO PIANTATION STREET M2, TURN LEFT TO RISSIK TURN RIGHT DIVILLERS TO PARK CITY IN JOHANNESBURG OR TURN LEFT JEOXLOVO, TURN LEFT TO WOLMARNE AND TURN LEFT HARRISION TO DEVILLERS TO PARK CITY IN JOHANNESBURG AND RETURN.

3)

5)

11)



# **GAZETTE**

LGKZNG08-2021-JUN **REGION: ALL** 

1) Application Number: APP0130008

Applicant: CH CRAIG ID NO. 5407290030081

Association: AUSWENT TAXI ASSOCIATION

Existing Licence Holder: NOT APPLICABLE

Gazette Number: LGKZNG08-2021-JUN 2)

Applicant Address: 4) 5 BENNIE GELDENHILLS RD AUSTERVILLE, DURBAN KWAZULU-NATAL KWA-ZULU NATAL

**Existing Licence Holder Address:** 6)

NOT APPLICABLE

Type of application: NEW OPERATING LICENCE 7)

Vehicle Type: MINIBUS TAXI 9) Region: DURBAN CENTRAL

**ID NO. NOT APPLICABLE** 

Operating Licence Number: LGKZN1303000578 8)

1 X 9-16 (SEATED) + 0 (STANDING) 10)

12.1 2202JE21004R00053150 - WENTWORTH TO DURBAN METRO

> FORWARD JOURNEY - WENTWORTH TO CITY FORWARD JOURNEY - WENTWORTH TO CITY FROM WENTWORTH TO CITY FROM WENTWORTH STARTING POINT TO RANK 53B IN DURBAN INTO ST. GERAN GROVE, RIGHT INTO TREASURE BEACH ROAD, LEFT INTO IPANEMA AVENUE, LEFT INTO OCEANDALE ROAD, RIGHT INTO TREASURE BEACH ROAD, RIGHT INTO MARINE DRIVE, LEFT INTO NERISSA ROAD, LEFT INTO HIGHBURY ROAD, INTO QUALITY STREET, LEFT INTO OGLE ROAD, RIGHT INTO GETERAT STREET, LEFT INTO ALABAMA ROAD, RIGHT INTO TARA ROAD, RIGHT INTO GAOD, RIGHT INTO GROTON ROAD, RIGHT INTO WHITEHEAD ROAD, LEFT INTO WEST ROAD, LEFT INTO CROTON ROAD, RIGHT INTO AMOORA ROAD, INTO OLIVE GROVE, RIGHT INTO IXORA ROAD, RIGHT INTO ARALIA CRESCENT, INTO VICTOR LAWLER ROAD, LEFT INTO AUSTERVILLE DRIVE, INTO CHAMBERLAIN ROAD, LEFT INTO BLUFF ROAD, LEFT INTO SAGE ROAD, LEFT INTO MILNER STREET, LEFT INTO BALFOUR ROAD, INTO JACOBS ROAD, INTO BLAMEY ROAD, RIGHT INTO THE ON-RAMP TO THE SOUTHERN FREEWAY, LEFT INTO THE OFF-RAMP TO MOORE ROAD, ALONG MOORE ROAD, RIGHT INTO WARWICK AVENUE - INTO RANK 53B IN WARWICK AVENUE.

> OTT.
>
> 1.1. RIGHT INTO ALICE STREET, RIGHT INTO GREY STREET, LEFT INTO COMMERCIAL ROAD, LEFT INTO FIELD STREET, RIGHT INTO PRINCE EDWARD.
>
> STREET, RIGHT INTO SOLDIERS WAY AND PROCEED TO RANK 53B IN SOLDIERS-WAY.

12.2 2202JE21004R00053155 - BANK NO 53B IN WARWICK AVENUE TO ADDINGTON HOSPITAL AND RETURN.

FROM RANK NO.53B IN WARWICK AVENUE TO ADDINGTON HOSPITAL AND RETURN INTO MARKET LINK ROAD, RIGHT INTO MARKET ROAD, LEFT INTO WEST STREET, RIGHT INTO POINT ROAD, LEFT INTO SOUTH BEACH AVENUE/BELL STREET - LEFT INTO PRINCE STREET, INTO GILLESPIE STREET LEFT INTO BRINCE STREET, RIGHT INTO MEST STREET, RIGHT INTO MEST STREET, RIGHT INTO SOUTH STREET, RIGHT INTO FAREWELL STREET, RIGHT INTO SMITH STREET, RIGHT INTO WARWICK AVENUE, INTO RANK 53B IN WARWICK AVENUE.

12.3 2202JE21004R00053153 - CITY TO WENTWORTH

RETURN JOURNEY FROM EACH RANK - CITY TO WENTWORTH

FROM RANK NO.53B IN SOLDIERS WAY TO WENTWORTH ALONG SOLDIERS WAY, INTO GARDINER STREET, RIGHT INTO VICTORIA EMBANKMENT, INTO THE ON-RAMP TO THE SOUTHERN FREEWAY (M4), ALONG THE SOUTHERN FREEWAY, LEFT INTO JACOBS OFF-RAMP, LEFT INTO QUALITY STREET, RIGHT INTO AUSTERVILLE DRIVE, LEFT INTO VICTOR LAWLER ROAD, INTO ARALIA CRESCENT, LEFT INTO IXORA ROAD, LEFT INTO OLIVE GROVE, INTO AMOORA ROAD, LEFT INTO CROTON ROAD, RIGHT INTO WHITEHEAD ROAD, LEFT INTO CYCAS ROAD, LEFT INTO AMOORA ROAD, LEFT INTO TARA ROAD, LEFT INTO ALABAMA ROAD, RIGHT INTO RETREAT STREET, LEFT INTO GOLE ROAD, RIGHT INTO QUALITY STREET, INTO HIGHBURY ROAD, RIGHT INTO NERRISA ROAD, RIGHT INTO MARINE DRIVE, LEFT INTO TREASURE BEACH ROAD, LEFT INTO OCEANDALE ROAD, RIGHT INTO TREASURE BEACH ROAD, RIGHT INTO ST. GERAN GROVE, TO THE END POINT AT HAWAII PLACE.

**RETURN ROUTE NO.2.** 

FROM RANK NO.53B IN WARWICK AVENUE TO WENTWORTH INTO MARKET LINK ROAD, RIGHT INTO MARKET ROAD, INTO WILLIAMS ROAD, LEFT INTO FHOM HANK NO.53B IN WAHWICK AVENUE TO WENT WORTH INTO MARKET LINK HOAD, HIGHT INTO MARKET HOAD, INTO WILLIAMS HOAD, LEFT INTO MOORE ROAD, INTO THE ON-RAMP TO THE SOUTHERN FREEWAY, LEFT MOORD THE SOUTHERN FREEWAY, LEFT INTO CALRIWOOD/JACOBS OFF-RAMP, ALONG JACOBS ROAD, INTO BALFOUR ROAD, LEFT INTO PHILLIP FRAME STREET, INTO HIME STREET, LEFT INTO LAWLEY STREET, RIGHT INTO QUALITY STREET, RIGHT INTO AUSTERVILLE DRIVE, LEFT INTO VICTOR LAWLER ROAD, INTO ARALIA CRESCENT, LEFT INTO IXORA ROAD, LEFT INTO OLIVE GROVE, INTO AMOORA ROAD, LEFT INTO CROTON ROAD, RIGHT INTO WIEST ROAD, RIGHT INTO WHITEHEAD ROAD, LEFT INTO CROTON ROAD, RIGHT INTO WIEST ROAD, RIGHT INTO MOORA ROAD, LEFT INTO TARA ROAD, LEFT INTO ALABAMA ROAD, RIGHT INTO DETREAT STREET, LEFT INTO OGLE ROAD, RIGHT INTO WAILTY STREET, INTO HIGHBURY ROAD, RIGHT INTO RERISA ROAD, RIGHT INTO MARINE DRIVE, LEFT INTO TREASURE BEACH ROAD, LEFT INTO CEANDALE ROAD, RIGHT INTO BENVE, LEFT INTO TREASURE BEACH ROAD, LEFT INTO THE END POINT AT HAWAU IP ACE HAWAII PLACE



**REGION: ALL** 

LGKZNG08-2021-JUN

1) Application Number: APP0130026

Applicant: ET KHAMBULE 3) ID NO. 6110190495086 Association: NOT AVAILABLE

Gazette Number: LGKZNG08-2021-JUN 2) 4)

**Applicant Address:** HOUSE NO:D 4851 SECTION 4 MADADENI 2951

Existing Licence Holder Address: NOT APPLICABLE 6)

**Existing Licence Holder:** NOT APPLICABLE **ID NO.** NOT APPLICABLE 5)

Operating Licence Number: NOTAVAILABLE

8)

Vehicle Type: OTHER 9)

Region: UTHUKELA 11)

7)

1 X 15 (SEATED) + 0 (STANDING) 10)

KZPRERC2836475 - SCHOLARS AND THEIR PERSONAL EFFECTS:

Type of application: NEW OPERATING LICENCE

KZPRERC2836475 - SCHOLARS AND THEIR PERSONAL EFFECTS:
HOUSE 4851 MADADENI TO LENOXTON PRIMARY SCHOOL
FROM HOUSE 4851 MADADENI TO LENOXTON PRIMARY SCHOOL
FROM HOUSE 4851 MADADENI TO LENOXTON PRIMARY SCHOOL
THEN CROSS PRINCE NANDI DRIVE ROAD TO HOUSE NO. D4862 AND PICK UP 2 CHILDREN, THEN YOU TURN RIGHT TO 4850 AND PICK UP 1 CHILD,
THEN CROSS PRINCE NANDI DRIVE ROAD TO HOUSE NO. D10371 AND D10372 PICK UP 2 CHILDREN AND THEN BACK TO PRINCE NANDI ROAD
PROCEED TO HOUSE NO. D5100 PICK UP 1 CHILD, PROCEED TO SECTION 3 HOUSE NO. 2857 PICK UP 1 CHILD, THEN TURN LEFT AND RIGHT TO
MASHOBANE ROAD PROCCED TO MEADOWLANDS HOUSE NO. 196 PICK UP 1 CHILD THEN TURN LEFT TO JZ MOAYIZIVELE ROAD AND TURN LEFT TO
HOSPITAL STREET PROCCED TO SECTION 7 HOUSE NO. 189 PICK UP 1 CHILD PROCEED TO SECTION 5 HOUSE NO. 8121 PICK UP 2 CHILDREN AND
TURN LEFT TO NKOSI BHAMBATHA ROAD THEN TURN LEFT TO SYMMKELA ROAD, HOUSE NO. 1838 PICK 2 CHILDREN, TURN LEFT AND RIGHT
ACROSS MAJUBA ROAD PROCEED SECTION 1 - HOUSE NO. 977 LAST PICK 2 CHILDREN, THEN TURN LEFT TO MAJUBA ROAD ASIPHEPHE THEN TURN
RIGHT TO HARDWICK STREET AND LEFT TO PATERSON STREET TO BUSY BEE PRIMARY SCHOOL, DROP 5 CHILDREN TURN RIGHT TO SUTHERLAND
STREET THEN TURN LEFT TO KIKLAND STREET THEN TURN RIGHT TO 70 LYMPICK STREET TO SE VAUWDEK PRIMARY SCHOOL. THEN DROP 5 CHILDREN,
THEN LEFT AND RIGHT TO SCOTT STREET THEN TURN RIGHT TO 12 DROPPER STREET LAST DROP 5 CHILDREN LENOXTON PRIMARY SCHOOL.
AFTERNOON TRIP - STARTING AT 14400 AT THE REVERSED PICK AND DROP OFF & FINISHING AT 16400 AT HOUSE NO. 4851.

3)

5)



# **GAZETTE**

LGKZNG08-2021-JUN **REGION: ALL** 

Application Number: APP0130028 1)

Applicant: FV HLONGWANE ID NO 7507025324085

**ID NO. NOT APPLICABLE** 

Association: UMZINTO TAXI OWNERS ASSOCIATION

Gazette Number: LGKZNG08-2021-JUN 2)

Applicant Address: 4)

PO BOX 36076 UMZINTO

**Existing Licence Holder Address:** 6)

NOT APPLICABLE

Type of application: NEW OPERATING LICENCE 7)

Existing Licence Holder: NOT APPLICABLE

Vehicle Type: MINIBUS 9) 11) Region: UGU-OGWINI

Operating Licence Number: LGKZN1003000218 8)

1 X 15 (SEATED) + 0 (STANDING) 10)

12.1 2209WC2206LS00053657 - UMZINTO TO SCOTTBURGH & RETURN.

DEPART FROM UMZINTO TAXI RANK, TURN LEFT INTO UMZINTO OLD MAIN ROAD, TURN LEFT INTO UMZINTO PARK RYNIE ROAD, DROP OFF AND PICK UP AT UMZINTO SECONDARY SCHOOL POINT, TURN LEFT INTO COURT ROAD DROP OFF AND PICK UP AT OK FOOD MARKET PROCEED AND TURN LEFT INTO R612 DROP OFF AND PICK UP AT UMZINTO PRISON, PROCEED ALONG R612 PICK UP AND DROP OFF AT KWAMELH LOENTOMBI POINT, PROCEED PICK UP AND DROP OFF AT KWAMELH LOENTOMBI POINT, PROCEED PICK UP AND DROP OFF AT ELLINGHAM ESTATES TURN OFF, PROCEED ALONG R612, PICK UP AND DROP OFF AT PENNY ROAD (PARK HILL GARAGE) PROCEED ALONG THE SAME ROAD PICK UP AND DROP OFF AT KARIMS LANE, PICK UP AND DROP OFF AT HOME AFFAIRS TURN OFF, DROP OFF AND PICK UP AT CAFÉ ERICA AND TOTAL GARAGE POINT, DROP OFF AND PICK UP AT RAILWAY STATION, DROP OFF AND PICK UP AT CONVENT ROAD TURN OFF, PROCEED ALONG FIRST STREET PARK RYNIE TURN LEFT INTO MAIN STREET, BEACH ROAD, DROP OFF AND PICK AT THE PILLAY MARKET, PROCEED ALONG MAIN STREET AT THE INTERSECTION TURN RIGHT INTO R102 DROP OFF AND PICK UP AT MONTANA POINT, PROCEED ALONG R102 DROP OFF AT SCOTTBURGH MALLTURN OFF, DROP OFF AND PICK UP AT GJ CROOKES HOSPITAL, PROCEED ON THE SAME ROAD INTO SCOTTBURGH TAXI RANK.

12.2 2209WC2209WC00053649 - UMZINTO TO GHANDINAGER

FROM UMZINTO TAXI RANK, TURN RIGHT INTO UMZINTO OLD MAIN ROAD (P197/1), TURN LEFT INTO UNNAMED ROAD TO RIVERSIDE PARK. DROP OF AND PICK UP AT THE PARKING AREA ALONG THE UNNAMED ROAD AT RIVERSIDE PARK. TURN RIGHT BACK INTO UNNAMED ROAD AND TURN LEFT INTO OLD MAIN ROAD P197/1, DROP OFF AND PICK UP AT TEMPLE ROAD TURN OFF ALONG THE SAME OLD MAIN ROAD, DROP OFF AND PICK UP AT HAZELWOOD STORE PROCEED ALONG OLD MAIN ROAD, TURN RIGHT INTO FLAMINGO ROAD LEADING TO GHANDINAGER TOWNSHIP, DROP OFF AND PICK UP AT THE INTERSECTION OF NIGHTINGALE ROAD, DROP OFF AND PICK UP AT INTERSECTION OF NIGHTINGALE AND PELICAN ROAD, TURN RIGHT INTO FALCON ROAD, DROP OFF AND PICK UP AT INTERSECTION OF RIGHTINGALE AND FALCON ROAD, TURN LEFT INTO NIGHTINGALE ROAD, TURN RIGHT INTO FLAMINGO ROAD, DROP OFF AND PICK AT THE INTERSECTION OF FLAMINGO AND P197/1 (UMZINTO OLD MAIN ROAD), TURN LEFT INTO P197/1 DROP OFF AND PICK UP AT HAZELWOOD STORE, DROP OFF AND PICK TEMPLE ROAD PROCEED ALONG OLD MAIN ROAD P197/1 DROP OFF AND PICK UP AT TURN OFF TO RIVERSIDE PARK PROCEED ALONG THE SAME ROAD AND TURN LEFT INTO UMZINTO TAXI RANK AND DROP PASSENGERS.

12.3 2209WC31001F10053650 - UMZINTO TO BHIZANA AND RETURN

DEPART FROM UMZINTO TAXI RANK, TURN LEFT AT UMZINTO OLD MAIN ROAD, TURN LEFT ESPERANZA SEZELA ROAD AND TURN RIGHT INTO FREEWAY SOUTHBOUND UNTIL THE END OF THE FREEWAY PROCEED ALONG R61 DIRECT TO BHIZANA TAXI RANK. RETURN:

DEPART FROM BHIZANA TAXI RANK AND TURN RIGHT INTO R61 FREEWAY PROCEED STRAIGHT UNTIL BEGINNING OF THE N2 FREEWAY NORTH BOUND AT SOUTHBROOM PROCEED ALONG THE N2 FREEWAY, TURN LEFT AT THE SEZELA INTERSECTION, TURN LEFT AGAIN INTO ESPERANZA SEZELA ROAD, OFF LOAD AT BURTON AND OFF LOAD AT NYUSWA, OFF LAOD AT KWA SHABALALA, OFF LOAD AT GILBHEN, OFF LOAD AT NOLOVIN AND OFF LOAD AT MAHLUBI STORE, OFF LOAD AT BHINIVA, OFF LOAD AT EPULANGWEN, OFF LOAD AT CHIBINI, OFF LOAD AT ESPERANZA, OFF LOAD AT ENGINE MOTOR GARAGE, OFF LOAD AT FNB BANK, OFF LOAD AT KISMET STORE AND OFF LOAD AT CHECKOUT STORE, PASS ROBOT TURN RIGHT AT UMZINTO TAXI RANK AND RETURN

12.4 2209WC2209WC00053651 - 4. UMZINTO TO MALANGENI AREA (FORWARD JOURNEY)

DEPART FROM THE UMZINTO TAXI RANK, TURN LEFT INTO THE UMZINTO OLD MAIN ROAD, DROP OFF AND PICK UP PASSENGERS AT STANDARD AND FIRST NATIONAL BANKS, TURN LEFT INTO ESPERANZA SEZELA ROAD, DROP AND PICK UP PASSENGERS AT UMZINTO STATION, PROCEED ALONG THE SAME ROAD, DROP AND PICK UP PASSENGERS AT DISTRIPTION, PROCEED ALONG THE SAME ROAD, DROP AND PICK UP PASSENGERS AT DISTRIPTION, PROCEED ALONG THE SAME ROAD, DROP AND PICK UP PASSENGERS AT DISTRIPTION, PROCEED ALONG THE SAME ROAD, DROP AND PICK UP PASSENGERS AT DISTRIPTION (PLANGWEN), PROCEED ALONG THE SAME ROAD, DROP AND PICK UP PASSENGERS AT BENEVA INTERSECTION, DROP AND PICK UP PASSENGERS AT AMAHLUBI STORE (KWAHLANTI), DROP OFF AND PICK UP PASSENGERS AT KWAJIJI INTERSECTION, DROP AND PICK UP PASSENGERS AT AMAHLUBI STORE (KWAHLANTI), DROP OFF AND PICK UP PASSENGERS AT KWAJIJI INTERSECTION, DROP AND PICK UP PASSENGERS AT TOLD ROME OF AND PICK UP PASSENGERS AT STANDAND POR AND PICK UP PASSENGERS AT STANDAND PROCEED ALONG THE SAME ROAD, DROP OFF AND PICK UP AT SEZELA ROAD INTERSECTION, DROP OFF AND PICK UP PASSENGERS AT STANDAND PROCEED ALONG THE SAME ROAD, DROP OFF AND PICK UP AT THE D13 ROAD INTERSECTION, TURN LEFT INTO D13. DROP OFF AND PICK UP AT KWASHANDE LOADING ZONE, PROCEED ALONG THE SAME ROAD, DROP OFF AND PICK UP AT KWAMNGOMA TURN RIGHT INTO D13 ROAD. PROCEED ALONG THE SAME ROAD, PROCEED ALONG THE SAME ROAD, DROP OFF AND PICK UP AT KWAMNGOMA TURN RIGHT INTO D13 ROAD. PROCEED ALONG THE SAME ROAD, PROCEED ALONG THE SAME ROAD. DROP OFF AND PICK UP AT KWAMNANDE ROAD UNTIL THE INTERSECTION WITH ESPERANZA SEZELA ROAD, CROSS OVER TO THE UNNAMED ROAD. DROP OFF AND PICK UP AT KWAMNASITHELA, TURN LEFT INTO BENEVA COMPOUND, DROP OFF AND PICK UP AT MAGUNDENYANA, DROP OFF AND PICK UP AT TWAMNASITHELA, TURN LEFT INTO BENEVA COMPOUND, DROP OFF AND PICK UP AT MAGUNDENYANA, DROP OFF AND PICK UP AT EXMANDENTANDE. PROCEED ALONG THE UNNAMED ROAD. DROP OFF AND PI



LGKZNG08-2021-JUN **REGION: ALL** 

#### 12.5 2209WC2209WC00053658 - UMZINTO TO DUMISA

#### FORWARD JOURNEY.

FROM UMZINTO TAXI RANK, TURN RIGHT INTO UMZINTO OLD MAIN, TURN LEFT INTO RIVERSIDE PARK, DROP OFF AND PICK UP PASSENGERS AT THE PARKING AREA, PROCEED TO THE UMZINTO OLD MAIN ROAD AND TURN LEFT, ALONG THE MAIN ROAD, DROP OFF AND PICK UP PASSENGERS AT TEMPLE ROAD, DROP OFF AND PICK UP PASSENGERS AT HAZELWOOD STORE, PROCEED ALONG THE OLD MAIN ROAD, TURN LEFT INTO D153 ROAD, PROCEED ALONG THE D153 ROAD, THEN DROP OFF AND PICK UP AT KARIMS, PROCEED ALONG D153 ROAD, DROP OFF AND PICK UP AT OQALWENI, PROCEED ALONG THE D153 ROAD, DROP OFF AND PICK UP PASSENGERS AT MUNGISA, DROP OFF AND PICK UP PASSENGERS AT MUNGISA, DROP OFF AND PICK UP PASSENGERS AT MORD AND RICK UP ASSENGERS AT MORD AND RICK UP ASSENGERS AT MORD PICK UP AT KWANTOBELA STORE, DROP OFF AND PICK UP PASSENGERS AT KWAMVUBU ESIQIWINI, PROCEED ALONG THE SAME ROAD, DROP OFF AND PICK UP BASSENGERS AT MANDING A EPINIGINI. ALONG THE SAME ROAD, DROP AND PICK UP PASSENGERS AT KWADUMISA ERINGINI.

PICK UP AND DROP OFF PASSENGERS AT KWADUMISA ERINGINI, PROCEED ALONG D153 ROAD, PICK UP AND DROP AT KWAMBULU ESIQIWINI, PROCEED ALONG THE SAME ROAD, PICK UP AND DROP OFF PASSENGERS AT KWANTOBELA STORE PROCEED, PICK UP AND DROP OFF PASSENGERS AT KWANGCOBO STORE, PROCEED ALONG THE SAME ROAD, PICK UP AND DROP OFF PASSENGERS AT EDIPHWINI RANK, PROCEED ALONG THE SAME ROAD, PICK UP AND DROP OFF PASSENGERS AT KWAMAKHANYA, PROCEED PICK UP AND DROP OFF PASSENGERS AT KARIMS, PROCEED ALONG THE SAME ROAD, PICK UP AND DROP OFF AT OQALWENI, PROCEED AND PICK PASSENGERS AT KARIMS, PROCEED ALONG THE SAME ROAD (D153), TURN RIGHT INTO UMZINTO OLD MAIN ROAD, PICK UP AND DROP OFF PASSENGERS AT TEMPLE ROAD, PROCEED ALONG THE SAME ROAD, PICK UP AND DROP OFF PASSENGERS AT TEMPLE ROAD, PROCEED ALONG THE OLD MAIN ROAD, TURN RIGHT INTO RIVERSIDE PARK PARKING AREA, DROP OFF AND PICK UP PASSENGERS AND RETURN INTO UMZINTO OLD MAIN ROAD, TURN LEFT INTO UMZINTO TAXI RANK.

#### 12.6 2209WC22067A10053656 - 9. UMZINTO TO PORT SHEPSTONE

FROM UMZINTO TAXI RANK, TURN LEFT INTO OLD MAIN ROAD, TURN LEFT INTO ESPERANZA TO SEZELA ROAD, TURN RIGHT TO (N2) SOUTH BOUNDARY, TURN LEFT INTO R102, DROP OFF ONLY, AT THE INTERSECTION OF R102 PAIRVIEW MISSION UMZUMBE ROAD, DROP OFF ONLY AT THE INTERSECTION OF R102 AND UMZUMBE STATION ROAD, DROP OFF MELVILLE ROAD INTERSECTION OF R102 AND UMZUMBE STATION ROAD, DROP OFF MELVILLE ROAD INTERSECTION AND R102, DROP OFF ONLY AT SOUTH PORT, TURN OFF ALONG R102, DROP OFF ONLY AT THE SEA PARK ALONG R102, TURN RIGHT INTO AKIEN STREET, TURN LEFT INTO NELSON MANDELA DRIVE, TURN RIGHT INTO RYDER ROAD, PROCEED INTO THE RANK, OFFLOAD AND PICK UP

#### RETURN JOURNEY.

FROM PORT SHEPSTONE TAXI RANK, INTO RYDER ROAD, TURN LEFT INTO SHEPSTONE STREET, TURN RIGHT INTO REYNOLD STREET, TURN RIGHT INTO COLLEY STREET, TURN LEFT INTO BAZLEY STREET, LEFT AGAIN INTO R102, TURN RIGHT AGAIN IN N2 FREEWAY NORTH BOUNDARY, TURN LEFT INTO ESPERANZA SEZELA RAOD, DROP OF AT BURTON INTERSECTION OF ESPERANZA SEZELA AND R102, DROP OFF AT KWA NYUSWA AT SHABALALA, DROP OFF AT GLIBHENI DROP OFF AT KWAJIJI JUNCTION, TURN RIGHT INTO UMZINTO OLD MAIN ROAD, TURN RIGHT INTO UMZINTO OLD MAIN ROAD, TURN RIGHT INTO UMZINTO OLD MAIN ROAD, TURN RIGHT INTO UMZINTO TAXI RANK AND OFF LOAD PASSENGERS.

#### 12.7 2209WC21004R00053648 - UMZINTO TO DURBAN

DEPART FROM UMZINTO TAXI RANK, TURN LEFT INTO UMZINTO OLD MAIN ROAD, TURN LEFT INTO PARK RYNIE – UMZINTO ROAD, TURN LEFT INTO R6129 (PARK RYNIE IXOPO ROAD), TURN LEFT INTO R104, THEN INTO N2 FREEWAY NORTH BOUND, TURN LEFT INTO JOYNER ROAD, TURN RIGHT INTO JEFFELS ROAD, DROP OFF POINT AT THE INTERSECTION OF PROSPECTION ROAD, TURN RIGHT INTO OLD SOUTH COAST ROAD, TURN LEFT INTO PRINCE MCWAYIZENI DRIVE, UTRN RIGHT INTO MANGOSUTHU HIGHWAY, DROP OFF POINT AT THE UMLAZI TEHUIS HOTEL ENTRANCE, PROCEED ALONG PSINCE MCWAYIZENI DRIVE, TURN RIGHT INTO MANGOSUTHU HIGHWAY, DROP OFF POINT AT THE UMLAZI TEHUIS HOTEL ENTRANCE, PROCEED ALONG SOUTH COAST ROAD, DROP OFF POINT AT SJ.SMITH HOSTEL ENTRANCE, PROCEED ALONG THE SOUTH COAST, DROP OFF POINT AT REBRANK RAILWAY STATION, PROCEED ALONG SOUTH COAST ROAD, THEN TURN LEFT INTO EDWARD ENTRANCE, PROCEED TO UMBILO ROAD DROP OFF POINT AT KING EDWARD ENTRANCE, PROCEED ALONG UMBILO ROAD THEN TURN RIGHT INTO THE RANK NO 2900-293 AND GREED ALONG UMBILO ROAD THEN TURN RIGHT INTO THE RANK NO 2900-293 AND GREED ASSENCEDS. 293 AND OFFLOAD PASSENGERS

DEPART FROM THE TAXI RANK 290-293 WARWICK AVENUE, DURBAN, TURN LEFT INTO WEST STREET, TURN RIGHT INTO PARK STREET AT THE INTERSECTION WITH SMITH STREET, TURN RIGHT INTO SOUTHERN FREEWAY (M4), LEFT INTO THE N2 SOUTH BOUND, PROCEED STRAIGHT, TURN LEFT INTO THE R100, TURN RIGHT INTO R120, DROP OFF POINT AT THE GJ CROOKES HOSPITAL ENTRANCE, PROCEED ALONG THE R102, TURN RIGHT INTO R612, DROPO OFF AND PICK UP AT UMZINTO PRISON ENTRANCE, TURN RIGHT INTO PARK RYNIE UMZINTO ROAD, TURN RIGHT INTO UMZINTO TAXI RANK AND OFF LOAD THE PASSENGERS.

#### 12.8

UMZINTO OLD MAIN ROAD, TURN RIGHT INTO UMZINTO TAXI RANK AND OFF LOAD THE PASSENGERS.

2209WC2209WC20053652 - UMZINTO TO KELSO
DEPART FROM UMZINTO TAXI RANK, TURN LEFT UMZINTO OLD MAIN ROAD, TURN LEFT INTO ESPERANZA SEZELA ROAD PROCEED, TURN LEFT INTO
D13 ROAD, PROCEED, TURN LEFT INTO R102, DROP OFF AND PICK UP AT SELBOURNE HOTEL GOLF CLUB, DROP AND PICK UP AT UMDONI PARK
ENTRANCE, PROCEED AT TEA GARDEN, DROP OFF AND PICK UP AT AIRES NURSERY TURN OFF, PROCEED ALONG R102, DROP OFF AND PICK UP AT
KELSO CLINIC SHELTER, PROCEED AND TURN RIGHT INTO KELSO STATION ROAD, DROP OFF AND PICK UP AT THE STATION, PROCEED ALONG THE
SAME ROAD AT HAPPY WANDERERS CARAVAN PARK CIRCLE, DROP OFF AND PICK UP PASSENGERS, TURN BACK ALONG STATION ROAD, TURN
RIGHT INTO R102, DROP OFF AND PICK UP AT ABRAMS FARM, TURN OFF, PROCEED ALONG R102, DROP OFF AND PICK UP AT ELLINGHAM ESTATE
HOLIDAY RESORT, PROCEED, DROP OFF AND PICK UP AT HALFWAY SERVICE STATION, PROCEED RIGHT INTO R612, PROCEED STRAIGHT TO PARK
RYNIE STATION, DROP OFF AND PICK UP PASSENGERS

RETURN JOURNEY)
DEPART FROM PARK RYNIE STATION, TURN LEFT INTO R612, DROP OFF AND PICK UP PASSENGERS, AT PARK RYNIE SERVICE STATION, TURN LEFT INTO R102, DROP OFF AND PICK UP PASSENGERS AT ABRAMS FARMS, PROCEED ALONG R102, DROP OFF AND PICK UP PASSENGERS AT KELSO STATION ROAD, TURN OFF PROCEED ALONG R102, DROP OFF AND PICK UP PASSENGERS AT THE CLINIC SHELTER, DROP OFF AND PICK UP PASSENGERS AT PENNINGTON TEA GARDENS, TURN OFF, PROCEED, TURN RIGHT INTO D13 ROAD, DROP OFF AND PICK UP PASSENGERS AT NKOMBO POINT, PROCEED ALONG D13 ROAD, AT INTERSECTION, TURN RIGHT INTO SEZELA ESPERANZA ROAD, TURN RIGHT AGAIN INTO OLD MAIN ROAD UMZINTO AND TURN RIGHT INTO UMZINTO TAXI RANK

#### 12.9 2209WC2209WC00053653 - UMZINTO TO SHAYAMOYA (FORWARD JOURNEY)

DEPART FROM THE UMZINTO TAXI RANK, TURN LEFT AT THE UMZINTO MAIN ROAD, TURN LEFT INTO TOWN BOARD, PROCEED TO SHAYAMOYA ALONG UMZINTO ROAD, OFF LOAD AT THE TOWNSHIP AND RETURN.

DEPART FROM SHAYAMOYA TOWNSHIP, PICK UP AT PASSENGERS, TURN LEFT TO TOWN BOARD, OFF LOAD PASSENGERS, TURN RIGHT AND OFF LOAD AT KISMET, OFF LOAD AT KISMET, OFF LOAD AT ADAMS STORE, PROCEED TO UMZINTO AND OFF LOAD AT UMZINTO TAXI RANK AND OFF LOAD PASSENGERS.



LGKZNG08-2021-JUN REGION: ALL

#### 12.10 2209WC2206LS00053659 - UMZINTO TO IFAFA BEACH

FROM UMZINTO TAXI RANK TURN LEFT INTO OLD MAIN ROAD UMZINTO. FROM INTERSECTION TURN LEFT ESPERANZA SEZELA ROAD TURN RIGHT TO R102. DROP OFF OR PICK UP BURTON INTERSECTION, DROP OFF / PICK UP / DROP OFF ON PICK UP KWA MAGWAZA JIJI INTERSECTION AND R102 PROCEED ALONG R102 DROP OFF OR PICK UP KWA MAHLOKOHLOKO COMPOUND, PICK UP OR DROP OFF AT INTERSECTION OF R102 AND P560 ROAD (BAZILEY ROAD) DROP OFF OR PICK UP AT INTERSECTION FOR OND LAGOON DRIVE. TURN RIGHT INTO LAGOON DRIVE DROP OFF OR PICK UP AT INTERSECTION OF WATERWOOD HOLIDAY COTTAGES ENTRANCE DROP OFF BAZLEY BEACH CARAVAN CAMPING RESORT.

#### RETURN

RETURN ALONG LAGOON DRIVE DROP OFF AND PICK UP WATERWOOD COTTAGES, DROP OFF OR PICK UP P560 LAGOON DRIVE TURN LEFT INTO P560 DROP OFF OR PICK UP AT THE INTERSECTION OF P560 AND R102 (KINGSDALE) TURN LEFT INTO R102 DROP OFF OR PICK UP AT THE BANANA FARM ENTRANCE. RETURN ALONG R102 DROP OFF AND PICK UP AT WAS MAHLOKOHLOKO COMPOUND PROCEED ALONG R102, DROP OFF OR PICK UP KWA BURTON INTERSECTION TURN LEFT TO ESPERANZA SEZELA ROAD DROP OFF AND PICK UP KWA NYUSWA, DROP OFF AND PICK UP AT NDLOVINI, DROP OFF PICK UP KWA JUJI JUNCTION, DROP OFF AND PICK UP WHALLANTI, DROP OFF AND PICK UP AT BENEVA INTERSECTION, DROP OFF AND PICK UP CHIBINI, DROP OFF AND PICK UP AT SEYERANZA DRIFT STORE TURN OFF DROP OFF AND PICK UP UMZINTO RAILLWAY STATION, DROP OFF AT UMZINTO MOTOR GARAGE AND PICK UP TURN RIGHT TO UMZINTO OLD MAIN ROAD AT FNB DROP OFF AND PICK UP PROCEED ALONG MAIN ROAD PICK UP AND DROP OFF WIZINTO TOWN BOARD PROCEED ALONG MAIN ROAD, DROP OFF AT QUICK FITT OR PICK UP DROP OFF OR PICK UP AT KISMET TRADINGS STORE PICK UP OR DROP OFF AT ADAMS DROP OFF, OR PICK UP AT CURRY BAR, DROP OFF OR PICK UP AT CHECKOUT PROCEED ALONG MAIN ROAD TURN RIGHT INTO THE TAXI RANK.

(PICK UP ARE SUBJECT TO CONDITION 3 BELOW)

#### 12.11 2209WC2209WC00053654 - UMZINTO TO LUSIKISIKI

#### FORWARD JOURNEY.

DEPART FROM UMZINTO TAXI RANK AND TURN LEFT AT UMZINTO OLD MAIN ROAD, TURN LEFT INTO ESPERANZA SEZELA ROAD, TURN RIGHT INTO N2 FREEWAY SOUTH BOUND UNTIL THE END OF THE FREEWAY AND PROCEED ALONG R61 DIRECT TO LUSIKISIKI MUNICIPALITY TAXI RANK.

#### RETURN JOURNEY

DEPART FROM LUSIKISKI TAXI RANK, TURN RIGHT INTO R61 FREEWAY, PROCEED STRAIGHT UNTIL THE BEGINNING OF N2 FREEWAY NORTH BOUND AT SOUTH BROOM, PROCEED ALONG THE N2 FREEWAY, TURN LEFT AT SEZELA INTER CHANGE, TURN LEFT AGAIN INTO ESPERANZA SEZELA ROAD, OFF LOAD PASSENGERS AT ESPERANZA, OFF LOAD AT ENGINE GARAGE, OFF LOAD KISMET STORE AND OFF LOAD AT ENGINE GARAGE, OFF LOAD KISMET STORE AND OFF LOAD AT CHECKOUT STORE UMZINTO, PASS ROBOTS, TURN RIGHT, OFF LOAD PASSENGERS AT UMZINTO TAXI RANK.

# 12.12 2209WC2206LS00053655 - UMZINTO TO PORT ST. JOHNS (FORWARD JOURNEY)

DEPART FROM UMZINTO TAXI RANK, TURN LEFT UMZINTO OLD MAIN ROAD, TURN LEFT INTO ESPERANZA SEZELA ROAD, TURN RIGHT INTO N2 FREEWAY SOUTH BOUND, UNTIL END OF FREEWAY, PROCEED ALONG R61, DIRECT TO PORT ST. JOHNS MUNICIPALITY TAXI RANK.

#### (RETURN JOURNEY)

DEPART FROM PORT ST. JOHNS TAXI RANK, TURN RIGHT INTO R61, PROCEED STRAIGHT UNTIL THE BEGINNING OF N2 FREEWAY NORTH BOUND, AT SOUTH BROOM, PROCEED ALONG THE N2 FREEWAY, TURN LEFT AT THE SEZELA INTERCHANGE, TURN LEFT AGAIN INTO ESPERANZA SEZELA ROAD, OFF LOAD AT BURTON POINT AND OFF LOAD PASSENGERS AT NYUSWA TURN OFF, OFF LOAD AT SHABALALA POINT, OFF LOAD AT GILIBHENI, OFF LOAD PASSENGERS AT MAHLUBI STORE, OFF LOAD PASSENGERS, BENEVA OFF LOAD PASSENGERS AT WALLUBI STORE, OFF LOAD PASSENGERS, BENEVA OFF LOAD PASSENGERS AT WALLUBI STORE, TURN RIGHT AT UMZINTO TAXI RANK, OFF LOAD PASSENGERS.



LGKZNG08-2021-JUN **REGION: ALL** 

Application Number: APP0130040 1)

Applicant: MC MBHELE ID NO. 6901035494080

3)

7)

Association: MTWALUME TAXI ASSOCIATION

Type of application: NORMAL TRANSFER

Existing Licence Holder: TC MBEWANA 5)

ID NO. 6807225756081

Gazette Number: LGKZNG08-2021-JUN 2)

Applicant Address: 4) PO BOX 937 HIBBERDENE 4220

**Existing Licence Holder Address:** 6)

PO BOX 26010 HIBBERDENE KWA ZULU NATAL

Operating Licence Number: LGKZN1003001426 8)

1 X 13 (SEATED) + 0 (STANDING) 10)

Vehicle Type: MINIBUS 9) 11) Region: UGU-OGWINI

12.1 2206LS22067A10047684 - MTWALUME TO PORT SHEPSTONE

1.2 FROM MTWALUME TAXI RANK, ALONG OLD MAIN ROAD PORT SHEPSTONE AND HIBBERDENE TURN LEFT INTO HIBBERDENE SPAR TAXI RANK DROP AND PICK UP THEN TURN LEFT INTO PORT SHEPSTONE OLD MAIN ROAD ALONG RIGHT TURN INTO BAISLY STREET RIGHT TURN INTO CONNOR STREET ALONG LEFT TURN INTO REYNOLD STREET ALONG LEFT TURN INTO NELSON MANDELA AVENUE ALONG RIGHT TURN INTO PORT SHEPSTONE TAXI RANK.

OR-

ALONG OLD MAIN ROAD, RIGHT TURN INTO ANGLICAN CHURCH ROAD ALONG LEFT TURN INTO NELSON MANDELA AVENUE ALONG RIGHT TURN INTO PORT SHEPSTONE TAXI RANK OR ALONG MARBURGH ROAD INTO FACTORIES DROP AND PICK BACK INTO PORT SHEPSTONETAXI RANK.

12.2 2206LS22066V10047685 - MTWALUME TO UMZINTO

FROM MTWALUME ALONG OLD MAIN ROAD UMZINTO RIGHT TURN INTO MTWALUME STATION NO.79,LEFT TURN INTO N2 FREEWAY LEFT TURN INTO IFAFA BEACH NO.84 DROP AND PICK UP BACK TO N2 FREEWAY ALONG LEFT TURN INTO PARK RYNIE UMZINTO 104 ALONG WEST OF PARK RYNIE TO UMZINTO, RIGHT TURN INTO UMZINTO ALONG LEFT TURN INTO UMZINTO TAXI RANK.

FROM MTWALUME TAXI RANK LEFT TURN INTO UMZINTO OLD MAIN ROAD ALONG LEFT TURN INTO ESPERANZA MAIN ROAD TO UMZINTO ALONG RIGHT INTO UMZINTO MAIN ROAD ALONG RIGHT TURN INTO UMZINTO MAIN ROAD ALONG SCOTTBURGH HOSPITAL RIGHT TURN INTO SCOTTBURGH TAXI RANK DROP OFF OR ALONG PENNINGTON DROP OFF RENISHAW STATION BACK TO UMZINTO TAXI RANK.

RETURN JOURNEY

ALONG MAIN ROAD UMZINTO LEFT TURN INTO PARK RYNIE ROAD RIGHT TURN INTO N2 FREEWAY ALONG LEFT TURN INTO IFAFA BEACH 84 DROP BACK INTO N2 FREEWAY LEFT TURN INTO UMZUMBE RIGHT TURN ALONG MTWALUME 79 LEFT TURN INTO PORT SHEPSTONE OLD MAIN ROAD ALONG RIGHT TURN INTO MTWALUME TAXI RANK

RETURN FROM UMZINTO TAXI RANK ALONG MAIN ROAD RIGHT TURN INTO HIBBERDENE OLD MAIN ROAD ALONG RIGHT TURNS MTWALUME TAXI

12.3 22064C22063V00047687 - MTWAI LIME TO HIBBERDENE

ALONG MTWALUME TAXI RANK TO HIBBERDENE LEFT TURN INTO UMZINTO OLD MAIN ROAD, RIGHT TURN INTO MTWALUME STATION 79 RIGHT TURN INTO N2 FREEWAY ALONG LEFT TURN INTO HIBBERDENE SPAR TAXI RANK.

12.4 22064C22063U00047688 - 1.7 FROM MTWALUME TAXI RANK TO UMZUMBE

ALONG ISIPOFU ROAD P73 ALONG LEFT TURN INTO PEAKSTONE D895, ALONG LEFT TURN MSWILILI D946, ALONG RETURN FROM KWAHLONGWA STORE PICK AND DROP BACK TO MORRISONS CLINIC TAXI RANK D949 LEFT TURN INTO ETSHENI D950 PICK AND DROP ALONG KWAHLONGWA TRIBAL AUTHORITY TO HIBBERDENE.

ALONG KWAHLONGWA TRIBAL AUTHORITY ROAD RIGHT TURN INTO PORT SHEPSTONE OLD MAIN ROAD RIGHT TURN INTO BAISLY STREET ALONG LEFT TURN INTO CONNOR STREET ALONG RIGHT TURN TO REYNOLD STREET ALONG LEFT TURN TO PORT SHEPSTONE TAXI RANK.

USE THE SAME ROUTES AS ABOVE. ALL LOCAL ROUTES DROP AND PICK UPS.

12.5 22064C2100HE00049100 - MTWALUME TO PORT SHEPSTONE

FROM MTWALUME TAXI RANK, ALONG ISIPOFU ROAD TO OLD MAIN ROAD (PORT SHEPSTONE AND HIBBERDENE) LEFT INTO HIBBERDENE SPAR TAXI RANK (DROP AND PICK UP) LEFT INTO PORT SHEPSTONE OLD MAIN ROAD, TURN RIGHT INTO BAISLY STREET, RIGHT INTO CONNOR STREET, LEFT INTO REYNOLD STREET, LEFT INTO NELSON MANDELA AVENUE, RIGHT INTO PORT SHEPSTONE TAXI RANK.

OR
ALONG MAIN ROAD, RIGHT INTO ANGLICAN CHURCH ROAD, LEFT INTO NELSON MANDELA AVENUE, RIGHT INTO PORT SHEPSTONE TAXI RANK.

OR

ALONG MARBURGH ROAD INTO INDUSTRIAL AREA, DROP AND PICK AND RETURN INTO PORT SHEPSTONE TAXI RANK ALONG THE SAME ROUTE.

RETURN JOURNEY

ALONG NELSON MANDELA AVENUE RIGHT INTO REYNOLD STREET, LEFT INTO ACKEN STREET LEFT INTO DURBAN OLD MAIN ROAD TO HIBBERDENE AND INTO ISIPOFU OLD MAIN ROAD TO UMZUMBE MAGESTERIAL DISTRICT COURT AT TURTON INTO MTWALUME TAXI RANK.

LEFT INTO ISIPOFU ROAD TO MABHELENI SHAYA MOYA TAXI RANK, DROP AND PICK UP, AND RETURN TO MTWALUME TAXI RANK

OH
FROM MTWALUME TAXI RANK ALONG KWAHLONGWA TRIBAL AUTHORITY ROAD, RIGHT INTO PORT SHEPSTONE OLD MAIN ROAD, RIGHT INTO
BAISLY STREET, LEFT INTO CONNOR STREET ALONG RIGHT INTO REYNOLD STREET INTO PORT SHEPSTONE TAXI RANK AND RETURN ALONG SAME
ROUTE INTO REVERSE.



**GAZETTE** LGKZNG08-2021-JUN

**REGION: ALL** 

#### 22064C22066V10049101 - MTWALUME TO UMZINTO

FROM MTWALUME TAXI RANK ALONG ISIPOFU OLD MAIN ROAD TO UMZINTO, RIGHT INTO MTWALUME STATION, NO 79, LEFT INTO N2 FREEWAY, LEFT INTO IFAFA BEACH, NO R84 (DROP AND PICK UP) AND RETURN TO N2 FREEWAY, ALONG N2, LEFT INTO PARK RYNIE AND PROCEED TO UMZINTO ALONG R104 WEST, RIGHT INTO UMZINTO AND PROCEED TO UMZINTO TAXI RANK.

OR
FROM MTWALUME TAXI RANK LEFT INTO AND ALONG UMZINTO OLD MAIN ROAD, LEFT INTO ESPERANZA MAIN ROAD TO UMZINTO, RIGHT INTO

UMZINTO MAIN ROAD AND PROCEED RIGHT INTO UMZINTO OLD WAIN ROAD, LEFT INTO ESPERANZA MAIN ROAD TO UMZINTO, RIGHT INTO UMZINTO MAIN ROAD AND PROCEED RIGHT INTO UMZINTO TAXI RANK.

OR
RIGHT INTO PARK RYNIE OLD MAIN ROAD AND PROCEED TO SCOTTBURGH HOSPITAL, RIGHT TURN INTO SCOTTBURGH TAXI RANK, DROP OFF, AND PROCEED ALONG THE SAME ROUTE TO UMZINTO.

RETURN JOURNEY:
ALONG MAIN ROAD, R104 FROM UMZINTO, LEFT INTO PARK RYNIE ROAD RIGHT INTO N2 FREEWAY, LEFT INTO IFAFA BEACH, R84 DROP AND RETURN
INTO N2 FREEWAY, LEFT INTO UMZUMBE RIGHT TURN ALONG MTWALUME WEST SIDE OF MTWALUME R79 LEFT INTO PORT SHESPTONE OLD MAIN
ROAD ALONG ISIPOFU ROAD, RIGHT INTO MTWALUME TAXI RANK.
OR
FROM UMZINTO TAXI RANK ALONG MAIN ROAD RIGHT TURN INTO HIBBERDENE OLD MAIN RIGHT INTO MTWALUME TAXI RANK.

# MUNICIPAL NOTICES • MUNISIPALE KENNISGEWINGS

# **MUNICIPAL NOTICE 41 OF 2021**

# DANNHAUSER LOCAL MUNICIPALITY (KZ - 254)

8 Church Street Private bag X1011 Dannhauser 3080



Telephone: (034) 621 2666 Facsimile: (034) 621 3114 municipalmanager@dannhauser.gov.za

RESOLUTION ON LEVYING PROPERTY RATES IN TERMS OF SECTION 14 OF THE LOCAL GOVERNMENT: MUNICIPAL PROPERTY RATES ACT, 2004. (ACT NO. 6 of 2004).

Notice No. 31/05/2021 Date: 31/05/2021

MUNICIPAL NOTICE NO: of 31/05/2021

# DANNHAUSER MUNICIPALITY RESOLUTION LEVYING PROPERTY RATES FOR THE FINANCIAL YEAR 1 JULY 2021 TO 30 JUNE 2022

Notice is hereby given in terms of section 14(1) and (2) of the Local Government: Municipal Property Rates Act, 2004; that at its meeting of 26 May 2021, the Council resolved by way of council resolution number 12.1, to levy the rates on property reflected in the schedule below with effect from 01 July 2021.

CATEGORY OF PROPERTIES	Rate Ratio	Cent in the rand rate determined		
		for the relevant property category		
Agricultural properties		0.0038c/R		
Business and commercial properties		0.0531c/R		
Industrial properties		0.0533c/R		
Mining properties		0.0531c/R		
Municipal Properties		NIL		
Public service infrastructure properties		0.0038c/R		
Public benefit organisation properties		NIL		
Residential Properties		0.0152c/R		
Public Services Properties		0.0602c/R		
Worship Residential Properties		NIL		

# **EXEMPTIONS, REDUCTIONS AND REBATES**

**Residential Properties**: for all residential properties the municipality will not levy the first R50 000.00.The R50 000.00 is inclusive of the R15000.00 statutory impermissible rate as per section 17(1)(h) of the Municipality Property Rates Act.

Agricultural properties 50% Reduction
Business Properties 10% Reduction
Industrial Properties 10% Reduction
Mining Properties 10% Reduction
Public Services Infrastructure 30% Reduction
Residential Properties 20% Reduction
State Owned Properties 10% Reduction

# REBATES IN RESPECT OF A CATEGORY OF OWNERS OF PROPERTY ARE AS FOLLOWS:

Indigent owners: 100% rebate

Municipal Manager

Child Headed household: 100% rebate

Owners who are dependent on Pension or Social Grants for livelihood: 100% rebate

Full details of the Council resolution and rebates, reductions and exclusions specific to each category of owners of properties or owners of a specific category of properties as determined through criteria in the municipality's rates policy are available for inspection on the municipality's offices, website (<a href="www.dannhauser.gov.za">www.dannhauser.gov.za</a>) and to all Dannhauser municipality public libraries.

NAME: Wiseman Bonginkosi Nkosi

DESIGNATION: MUNICIPAL MANAGER

Dannhauser Municipality

Private Bag x 1011

Dannhauser

3080

Tel: 034 621 2666

WB Nkosi

Date

24–1

# **MUNICIPAL NOTICE 48 OF 2021**

# NAME OF THE MUNICIPALITY

# RESOLUTION LEVYING PROPERTY RATES FOR THE FINANCIAL YEAR 1 JULY 20XX TO 30 JUNE 20XX

Notice is hereby given in terms of section 14(1) and (2) of the Local Government: Municipal Property Rates Act, 2004; that at its meeting of **dd/month/year**, the Council resolved by way of council resolution number **xxx**, to levy the rates on property reflected in the schedule below with effect from **1 July 20XX**.

Category of property	Rate ratio	Cent amount in the Rand rate determined for the relevant property category
Residential property	1: 1	
Business and commercial property		
Industrial property		
Agricultural property		
Mining property		
Public service infrastructure property		
Public benefit organisation property		
Etc.		

# **EXEMPTIONS, REDUCTIONS AND REBATES**

**Residential Properties:** For all residential properties, the municipality will not levy a rate on the first **Rxxx** of the property's market value. The **Rxxx** is inclusive of the R15 000 statutory impermissible rate as per section 17(1)(h) of the Municipal Property Rates Act. \*insert any other exemptions and reductions here

Rebates in respect of a category of	owners of p	property are as	tollows
-------------------------------------	-------------	-----------------	---------

Indiaent	owners:		

156 No. 2301

Child headed households:

Owners who are dependent on Pension or Social Grants for their livelihood: ... Etc. (\*insert any other categories of owners of properties the municipality grants rebates here)

Full details of the Council resolution and rebates, reductions and exemptions specific to each category of owners of properties or owners of a specific category of properties as determined through criteria in the municipality's rates policy are available for inspection on the municipality's offices, website (<a href="www.municipality.gov.za">www.municipality.gov.za</a>) and public libraries within the municipality's jurisdiction.

NAME:

**DESIGNATION: MUNICIPAL MANAGER** 

BUSINESS ADDRESS AND TELEPHONIC DETAILS OF THE MUNICIPALITY

#### **MUNICIPAL NOTICE 49 OF 2021**



# **ETHEKWINI MUNICIPALITY**

# **TREASURY Office of the Deputy City Manager**

# PROMULGATION OF RESOLUTION LEVYING RATES

Notice is hereby given that on **27 May 2021** the Council of eThekwini Municipality adopted the following resolutions in conformity with the provisions of Section 14 of the Local Government: Municipal Property Rates Act 6 of 2004 and Section 17 (3) (a) (ii) of the Local Government: Municipal Finance Management Act 56 of 2003.

#### 1. DETERMINATION OF RATES

In terms of the Rates Policy 2021/2022 adopted by Council on 25 February 2021, the Municipality may levy different Rates for different categories of Property.

That the rate randage for the said financial year for the eThekwini Municipality, be and is hereby assessed and levied for the following categories at:

CATEGORY OF PROPERTY	<b>2021 Cents</b>	
	in the Rand	
Agricultural	0,3288	
Business & Commercial	2,982	
Outside Urban Development Line	1,9459	
Industrial	3,8484	
PSI	0,3288	
Residential	1,3152	
Unauthorised/ Abandoned/ Illegal Usage	11,8364	
Vacant Land	5,8966	
Sectional Title Registered Real Rights of extension	5,8966	
Mining property	3,8484	

Multiple Use Property will be dealt with in accordance with the Rates Policy.

# 2. Exemptions, Rebates and Reductions:

That the following reductions on the market value of the property and rebates on the rates payable, be and are hereby granted in accordance with the Rates Policy.

### 2.1 Residential Property:

That in addition to the statutory reduction of R15 000, a further reduction of R105 000 be and is hereby approved for property values exceeding R230 000.

# 2.1.1 Indigent Households:

That all residential property with a market value of R230 000 and less, as assigned in the valuation roll or supplementary valuation roll, be recognised as indigent households for the purposes of relief contemplated in the Indigent Policy and qualify for a 100% exemption from rates. Further to this that all residential households with a property market value of R230 001 up to and including R500 000 of which the aggregate monthly Household income is R3 760.00 or less, be eligible to apply for registration as an Indigent Household under the Indigent Policy.

# 2.1.2 Public Benefit Organisations:

That on application and approval, only Public Benefit Organisations listed in Clause 7.5 of the Municipality's Rates Policy 2021/2022 shall receive an exemption from rates.

# 2.1.3 <u>Senior Citizens, Disability Grantees / Medically Boarded Persons and Child Headed Households:</u>

- i. That where a property is not exempt from rates in terms of (2.1.1) above, a rebate not exceeding R5 290 or such lesser amount as may otherwise be payable, be and is hereby approved (in addition to the reduction stipulated in (2.1 above) for qualifying Senior Citizens, disability grantees / medically boarded persons and child headed households as defined in the rates policy.
- ii. That it be and is hereby resolved to place a maximum limit of R2 Million on the value of the property, in order to qualify for the Senior Citizens rebate in (2.1.3) above.
- iii. That it be and is hereby resolved that a rebate under Clause 7.2.2.4 of the rates policy may be granted to qualifying Senior Citizens who are trustees in a trust, notwithstanding that an independent professional person also holds office as a trustee and does not meet the qualifying criteria.
- iv. That it be and is hereby resolved that, for the purposes of Clause 7.4.2.3 (Child Headed Households) of the Rates Policy and the rebate contemplated in (i) above, no threshold limit be imposed on the value of the property.

#### 2.1.4 Life Rights Schemes and Retirement Complexes:

That on application and approval, a 25 % rebate be granted to qualifying Life Rights Schemes and Retirement Complexes registered in terms of the Housing Development Scheme for Retired Persons Act 65 of 1988.

# 2.2 Schools Not for Gain:

That a rebate of 50% be and is hereby granted to qualifying schools not for gain.

### 2.3 Bed & Breakfasts, Undertakings:

That on application and approval a rebate of 35% be granted to all bed & breakfast establishments that satisfy the requirements of the Rates Policy, as amended.

# 2.4 Back-Packer Lodges, Holiday Accommodation and Student Accommodation:

- i. That on application and approval, the following rebates shall apply to Back-packer establishments that satisfy the requirements of the Rates Policy, as amended:
  - a) Where up to 40 beds are available to guests, a rebate not exceeding 50% will apply;
  - b) Where up to 80 beds are available to guests, a rebate not exceeding 25% will apply;
- ii. That on application and approval, property let out for the purposes of Holiday Accommodation, be granted a rebate of 64 %
- iii. That on application and approval, property let out for the purposes of Student Accommodation, be granted a rebate of 25 %.
- iv. That the rebate for Student Accommodation be restricted to those properties that are located within areas identified in the Municipality's spatial development plans as being suitable for student accommodation. Where properties are owned by an Organ of State, the Organ of State must be registered as an institution of Higher Learning.

# 2.5 Natural and Other Disasters:

- i. That properties that have been damaged by a natural disaster, as defined in terms of the Disaster Management Act, 2002 may be revalued provided an application is made within sixty (60) days from the date of such natural disaster.
- ii. That on application and approval, a temporary rebate of 75% be granted in respect of property damaged by causes other than those defined by the Disaster Management Act, 2002, as contemplated in Clause 7.11.2 of the Rates Policy; fora period of six months or a portion thereof.
- iii. That on application and approval, a further temporary rebate of 75% be granted thereafter in respect of property referred to in Clause 7.11.2 of the Rates Policy for a period not exceeding six months provided an application is made within forty-five (45) days prior to the expiry of the six-month period.
- iv. That the rebate is granted on the category of property prior to damage.

v. That the Council may determine that a rebate be granted in relation to a disaster as envisaged in Clause 7.11.7 of the Rates Policy. In this regard a special rebate be allowed for

# 2.6 Vacant Land:

That the reduction of R30 000 on the market value of Vacant Land located in the 'outside the Urban Development Line', as defined in the amended Rates Policy, be granted.

# 2.7 Properties in the Ownership of the Municipality or Municipal Entities:

- i. That all municipal owned properties are exempted from property rates, except for Trading Services and municipal owned properties where the Municipality has entered into an agreement with any person, indicating otherwise.
- ii. That a rebate of 63% be and is hereby granted to the International Convention Centre in respect of property rates payable to the Municipality.

# 2.8 Nature Reserves and Conservation Areas:

That on application and approval, nature reserves and conservation areas shall be excluded from rates.

# **Economic Development:**

2.9.1 Economic Development Incentives applicable to valid and subsisting Rates Rebate Agreements concluded in the 2015-2016 to 2019-2020 financial years in accordance with Clauses 14.1-14.6 of the Rates Policy, as amended from time to time-

# (i) Greenfield Developments in Priority Areas:

That all non-residential developments which are located in Priority Areas, shall continue to receive a rebate limited to the difference between the Vacant Land rate randage and that of the intended use of the developed land until such time as the respective Agreements expire by effluxion of time or are terminated.

### (ii) Brownfield Developments in Priority Areas:

That all non-residential developments which are located in Priority Areas shall continue to receive a rebate based on the value of the development as per the table below until such time as the respective Agreements expire by effluxion of time or are terminated:

VALUE OF DEVELOPMENT	PERCENTAGE REBATE ON RATES
R (MILLIONS)	
0 - 50	15%
51 – 150	25%
151 – 300	50%
301 and above	65%

# 2.9.2 <u>Economic Development Investment Incentives Applicable 2021-2022:</u>

That subject to compliance with criteria contained in the Economic Development Incentive Policy read together, where applicable, with the Rates Policy, a rebate may be allowed for the following identified investment categories (i.e. Investment Value, Jobs Created, Targeted Sector, Spatial Priority). The rebate will be per property for greenfield and brownfield developments in commercial, industrial or multiple use developments.

The maximum rebate available will be the aggregate of the percentage rebates assigned to the qualifying criteria as set out in the table below:

CATEGORY	CRITERIA	INVESTMENT VALUE	MAXIMUM %AGE REBATE
Investment Value	New investment in any Industrial or Commercial or Mix Use Property	R0 – R299 million; or	10%
	Development.	>R300 million	20%
Jobs Created	FTE Jobs Created calculated post construction in new investment in any Sector for a fixed 3-year period.	All-inclusive values	
	• 50-250 jobs		10%
	• 251-500 jobs and above.		20%
Targeted Sectors	Investment in Targeted Sectors as defined in the Draft eThekwini Inclusive Growth Strategy 2021-2022 to 2026-2027.	All-inclusive values	40%

CATEGORY	CRITERIA	INVESTMENT	MAXIMUM %AGE
		VALUE	REBATE
Secondary Economic Nodes, Former Township Areas; Transit Oriented	Investment in Spatial Priority Area. As defined in the City's Spatial Development Plan & the eThekwini Inclusive Growth Strategy 2021-2022 to 2026-2027.	All-inclusive values.	20%

- (iii) The incentive policy will not be implemented retrospectively but rebates as stated herein will be implemented for a fixed 3-year period from date of approval or as approved from the date post construction.
- (iv) The Incentive is not available to residential property which has not been identified within the Densification Strategy of the City.

# 2.10 **Special Rating Areas:**

- i. That the existing Special Rating Areas as indicated in Annexure A be and are hereby noted.
- ii. That in respect of the Special Rating Areas, additional rates, as indicated in Annexure A hereto, be approved and levied (subject to any exclusions or exemptions determined in the Rates Policy) in respect of each category of rateable property within the boundaries of the Special Rating Area.
- iii. That for the purposes of **Clause 9** of the Rates Policy in relation to requirements for the determination of a new special rating area, the total minimum value of the rateable properties within the proposed boundaries of the area, be determined at R400 Million.

# 2.11 Consulates:

That property owned by Consulates be valued and rates be raised and recovered from the Department of International Relations and Co-operation in terms of the Diplomatic Immunities and Privileges Act 2001 (Act 37 of 2001).

# 2.12 Green Certified Buildings:

On application and approval by Council, all non-residential developments which fall within the City, as contemplated in the Green Building Incentive Policy of Council read together with the Rates Policy shall receive a rebate as set out below, for the 2021/2022 financial year:

# (a) **GREEN STAR**

Certification Description		Incentive/Provision	Responsibility		
6 Star	Mandatory: 6 Star rating, i.e. over 75 points, with a minimum of 14 points for ENE 1. Optional additional: 1. 6 points or more for the Socio-Economic Category, and/or 2. 3 points or more for the Innovation Category.	Rebate calculated on property rates tax payable: Mandatory: 35% reduction. Optional additional: 1. Additional 3%; and/or 2. Additional 2%.	Revenue Management Unit and Development Planning, Management and Environment Unit.		
5 Star	Mandatory: 5 Star rating, i.e. between 60 and 74 points, with a minimum of 8 points for ENE 1.  Optional additional: 1. 12 points or more for the Socio-Economic Category, and/or 2. 5 points or more for the Innovation Category.	property rates tax	Revenue Management Unit and Development Planning, Management and Environment Unit.		
4 Star	Mandatory: 4 Star rating, i.e. between 45 and 59 points, with a minimum of 4 points for ENE 1.  Optional additional: 1. 12 points or more for the Socio-Economic Category.	Rebate calculated on property rates tax payable: Mandatory: 9% reduction.  Optional additional: 1.Additional 6%	Revenue Management Unit and Development Planning, Management and Environment Unit.		

# (b) EDGE

Certification	Description	Incentive/Provision	Responsibility
Edge	Mandatory: Residential buildings to achieve minimum 20% less energy use (than National Building Regulations), 20% less water use, and 20% less embodied energy in materials, as per the EDGE tool.	property rates tax payable: Mandatory: 35%	Revenue Management Unit and Development Planning, Management and Environment Unit.

# 2.13 **Phasing in of Rates:**

A rate levied on property belonging to a Land Reform Beneficiary or his or her heirs must, after ten years from the date on which such beneficiary's title was registered in the office of the Registrar of Deeds, be phased in over a period of three financial years.

# 2.14 <u>Flat Service Charge Rate for Formal Properties Valued Below R230 000 and Informal</u> Settlements Where Water and Ablution Facilities Have Been Provided:

That a flat service charge rate be investigated for formal properties valued below R230 000 and those informal settlements where water and ablution facilities have been provided.

# **2.15** Date of Operation of Determination of Rates:

That this determination comes into operation on 1 July 2021.

# **2.16 Final Date for Payment of Rates:**

- i. Where rates are payable in monthly instalments, such payments shall be in twelve (12) equal or near equal instalments payable 21 days from the date of account.
- ii. Where rates are payable annually the final date for payment shall be 31 October 2021, provided that where this date falls on a Sunday or public holiday payment shall occur on the last working day prior to such Sunday or public holiday.

# 2.17 Administration Charge on Arrear Debts:

That the administration charge on arrear debts as referred to in Clause 9.8 of the Credit Control and Debt Collection Policy is determined at 10%. Collection of arrear debts is in accordance with the Credit Control and Debt Collection Policy.

# 2.18 Interest on Arrears:

That the interest rate to be applied to arrear accounts with effect 1 July 2021, shall be the interest rate as prescribed by Regulation 9 of the Municipal Property Rates Regulations, 2006.

# **ANNEXURE A – 2021/2022**

# ADDITIONAL RATES LEVIED ON SPECIAL RATING AREAS (2.10 REFERS)

Spec	cial Rating Areas	Residential	Business & Commercial	Industrial	Vacant Land	Agriculture	Unauthorised/ abandoned	Public Service Infrastructure
a)	Precincts bordered by Monty Naicker, Dorothy Nyembe, Anton Lembede and Dr Yusuf Dadoo Streets. (CBD Precinct)	0,001666	0,003779	0	0	0		
b)	Precinct bordered by Soldiers Way, Dr AB Xuma Road, Florence Nzama Street and Bram Fischer Road. (North East Business Precinct)	0	0,000629	0,000812	0,001244	0		
c)	Precinct bordered by Dorothy Nyembe Street, Margaret Mncadi Avenue, Beach Walk and Anton Lembede Street. (North East Business Precinct)	0	0,000629	0,000812	0,001244	0		
d)	Precinct bordered by Soldiers Way, Bram Fischer Road, Sylvester Ntuli, KE Masinga and Archie Gumede (Place) Roads. (North East Business Precinct)	0	0,000629	0,000812	0,001244	0		
e)	Precinct bordered by OR Tambo Parade, Dr Pixley KaSeme Street Mall, Rutherford and Gillespie Streets (South Beach Precinct).	0,002376	0,005387	0	0,010652	0		
f)	Umhlanga Promenade Precinct bordered by Ocean Way (South), Lot 430 (North), Lagoon Drive (West) and the Indian Ocean (East).	0,001099	0,002491	0	0,004926	0		
g)	Precinct bordered by Burlington Road, Burlington Drive, Nagel Road, Windsor Road, Midmar Road and Henley Road.	0,003107	0,007045	0	0,01393	0	0	0
h)	Umhlanga Village Precinct bordered by Flamingo Lane, Ocean Way, Lagoon Drive, McCauland Crescent, Weaver Crescent and the Ruth First Highway.	0	0,002932	0	0	0		
i)	Giba Gorge bordered by N3 Highway (South), Reservoir Road, Jan Smuts Avenue, Galloway Lane, Mountbatten Place, Alexander Drive, King Cetshwayo Highway (East), Portion 157 of Clifton (North) to Saint Helier Road (West)	0,000479	0	0	0,002148	0,00012		

Speci	al Rating Areas	Residential	Business & Commercial	Industrial	Vacant Land	Agriculture	Unauthorised/ abandoned	Public Service Infrastructure
37	Maytime Community bordered by M13 Highway, Woodside Avenue, Haygarth Road, Abrey Road, Msonti, Quilhall Lane, Alexander Avenue, Mtonbi and Victory Road.	0,002869	0,006505	0	0,012863	0		
	Area consisting of the length of Florida Road, from Lillian Road to Mitchell's Park, including properties on both sides of Florida Road.		0,007465	0	0	0	0,023047	
,	Westville Perth West Area bounded by Glencairn Close in the West, Stanley Teale Road in the South, Robert Herrick Avenue in the North and the eastern boundary consisting of Linford Place and Drayton Place in Westville	0,003522		0	0,003522			0
	Glenwood area bounded by Helen Joseph Road, King Dinuzulu Road, Berea Road,Turners Avenue, Che Guevara Road, Moore Road, Clark Road and Bulwer Road.		0,004509	0,005819				



# **ETHEKWINI MUNICIPALITY**

# TREASURY Office of the Deputy City Manager

UKUSHICILELWA KWESINQUMO SOKUBIZWA KWAMA-RATE

Lesi yisaziso sokuthi mhla zingama-**27 kuMeyi 2021** uMkhandlu kaMasipala weTheku wathatha lezi zinqumo ngaphansi kweSigaba 14 somthetho iLocal Government: Municipal Property Rates Act 6 yowezi-2004 kanye neSigaba 17 (3) (a) (ii) sika-Local Government: Municipal Finance Management Act, uMthetho 56 ka-2003:

#### 1. UKUNQUNYWA KWAMA-RATE

Ngokwenqubomgomo yama-rate yonyaka ka-2021/2022 eyaphasiswa wuMkhandlu mhla ka-25 kuFebhuwari 2021 uMasipala ungabiza ama-rate angafani maqondana nemikhakha eyehlukene yezindawo noma yezakhiwo.

Ukuthi isilinganiso erandini kulo nyaka wezimali kuMasipala waseThekwini siklanywe sama kanje kule mikhakha yezakhiwo:

Umkhakha wesakhiwo	Amasenti
	eRandini
Owolimo	0,3288
Amabhizinisi nezindawo zohwebo	2,982
Izakhiwo ezisendaweni engale komngcele wendawo ehlinzekwe	1,9459
ngezidingo	
Izimboni	3,8484
Ingqalasizinda yomphakathi	0,3288
Imizi	1,3152
Izakhiwo ezingagunyaziwe noma ezingekho emthethweni	11,8364
Umhlaba ongakhiwe	5,8966
Amalungelo atholakala ngama-sectional title	5,8966
Izakhiwo zezimayini	3,8484

Udaba lwezakhiwo ezisetshenziselwa izinto ezixubile luzobhekwa kanjengokuyalela kwenqubomgomo yama-rate.

# 2. <u>Ukuxegiselwa isibopho sokukhokha, izaphulelo nokwehliselwa:</u>

Lezi zaphulelo ezilandelayo emananini lezi zakhiwo ebezingadayiswa ngawo kanye nokuxegiselwa kuma-rates, ngaphansi kwenqubomgomo yama-rates kuzoma kanje:

# 2.1 Imizi

Ukuthi maqondana nemizi, ngaphezulu kwesaphulelo sika-R15 000, kuyavunywa ukuthi kuphinde kube nesaphulelo sika-R105 000 maqondana naleyo mizi enani layo lingaphezulu kuka-R230 000.

### 2.1.1 Imizi yabaswele

Ukuthi yonke imizi yokuhlala enani layo lingu-R230 000 nangaphansi ohlwini lokuklanywa kwamanani ezakhiwo noma isengezo salo, ayithathwe njengemizi yabaswele echazwe kwinqubomgomo yokubhekelela abaswele bese yethulwa wonke umthwalo wokukhokha ama-rate. Ngaphezu kwalokhu, yonke imizi enani layo lingu-R230 001 kuya ku R500 000 noma ngaphansi imali engenayo kuyona ngenyanga engu-R3 760.00 noma ngaphansi nayo ivumeleke ukuba ibhaliswe njengemizi yabaswele ngaphansi kwale nqubomgomo.

# 2.1.2 <u>Izinhlangano ezisiza umphakathi:</u>

Ukuthi emva kokufaka izicelo, zavunywa, izinhlangano ezisiza umphakathi ezisohleni olusendimeni 7.5 kwinqubomgomo yama-rate kaMasipala ka-2021/2022 zingawakhokhiswa ama-rate.

# 2.1.3 <u>Asebekhulile/Abahola impesheni vokukhubazeka/abangasasebenzi ngenxa yokugula kanve nemizi ephethwe vizingane:</u>

- (i) *Ukuthi lapho umuzi ungathulwanga isibopho sokukhokha ama-rates ngokuka 2.1.1 ngaphezulu*, isaphulelo esingeqi ku-R5 290 noma esinye isaphulelo esingaphansi obekufanele sikhokhwe, manje siyavunywa (*ngaphezu kokuxegiselwa okukhulunywa ngakho ku-2.1 ngenhla*) maqondana nabafanelekile abahola impesheni yokuguga, abahola impesheni yokugula/yokukhubazeka noma labo abayekiswe ukusebenza ngenxa yokugula kanye nemizi ephethwe yizingane njengoba ichaziwe kwinqubomgomo yama-rate.
- (ii) Ukuthi kuyanqunywa ukuthi kubekwe umkhawulo wezigidi ezimbili zamaRandi (R2 million) enanini lomuzi ukuze umnikazi athole lesi saphulelo esenzelwe abadala esishiwo ku-(2.1.3) ngaphezulu.
- (iii) Ukuthi kuyanqunywa ukuthi isaphulelo ngaphansi kwesigatshana 7.2.2.4 singanikezwa asebekhulile abanelisa izidingo abangamalungu ethrasti, yize noma engaba khona umuntu ozimele naye oyilungu lethrasti kodwa ongazanelisi izidingo zokufaneleka maqondana nokunikwa lesi saphulelo.

(iv)Ukuthi kuyanqunywa ukuthi, ngenhloso yesigatshana 7.4.2.3 (Imizi ephezwe yizingane) ngaphansi kwenqubomgomo yama-rate kanye nesaphulelo okukhulunywe ngaso ku(i) ngaphezulu, kungabekwa mkhawulo mayelana nenani lomuzi.

# 2.1.4 <u>Izinhlelo zamalungelo okuphila namakhaya asebethathe umhlalaphansi:</u>

Ukuthi emva kokufaka izicelo, zavunywa, izinhlelo zamalungelo okuphila namakhaya asebethathe umhlalaphansi abhalise ngaphansi komthetho iHousing Development Scheme for Retired Persons Act 65 ka-1988 behliselwe ngo-25%.

# 2.2 <u>Izikole ezingenzi inzuzo</u>:

Ukuthi izikole ezingenzi inzuzo ezanelisa izidingo ezibekiwe zinikwe isaphulelo sika -50%.

# 2.3 Ama-Bed & Breakfast:

Ukuthi emva kokufaka izicelo, zavunywa, zonke izindawo ezingama-Bed & Breakfast ezinelisa zonke izimfuno zenqubomgomo yama-rates njengoba ichitshiyelwe zithole isaphulelo sika-35%.

# 2.4 <u>Ama-Back-Packer Lodges, Izindawo zokuhlala ngamaholide nezindawo</u> zokuhlalisa abafundi

- i. Ukuthi emva kokufaka izicelo, zavunywa, kusebenze lezi zaphulelo ezilandelayo maqondana nezindawo ezingama-Back-Packer ezinelisa zonke izimfuno zenqubomgomo yama-rates njengalokhu ichitshiyelwe:
  - a) Lapho kunemibhede yokulala izivakashi engeqile kwengamashumi amane (40), indawo ithole isaphulelo esingeqile ku-50%;
  - b) Lapho kunemibhede yokulala izivakashi engeqile kwengamashumi ayisishiyagalombili (80), indawo ithole isaphulelo esingeqile ku-25%.
- ii. Ukuthi emva kokufaka isicelo, savunywa, kusebenze isaphulelo sika-64% maqondana nezindawo eziqashiselwa abasemaholidini;
- iii. Ukuthi emva kokufaka isicelo, savunywa, kusebenze isaphulelo sika-25% maqondana nezindawo zokuhlalisa abafundi.
- iv. Ukuthi isaphulelo ezindaweni zokuhlalisa abafundi sigcine kulezo zakhiwo ezisezindaweni ezisohlelweni lukaMasipala lokuthuthukiswa kwezindawo njengalezo ezikufanele ukuhlalisa abafundi. Lapho indawo kungeyesakhiwo noma

umnyango kahulumeni, leso sakhiwo noma lowo mnyango kumele ubhaliswe njengesikhungo semfundo ephakeme.

# 2.5 <u>Izibhicongo zemvelo nezinye izibhicongo</u>

- (i) Ukuthi izakhiwo ezilinyazwe yizehlakalo zemvelo, njengokuba zichaziwe ngaphansi koMthetho iDisaster Management Act, 2002 amanani azo angabuyekezwa, kwencike ekwenziweni kwesicelo zimgakapheli izinsuku ezingamashumi ayisithupha (60) kusukela ngosuku lwaleso sehlakalo semvelo.
- (ii) Ukuthi emva kokufakwa kwezicelo, zavunywa, izakhiwo ezilinyazwe okunye okungekona lokho okuchazwe kuDisaster Management Act, 2002, kanjengoba kuchaziwe kwindima 7.11.2 yenqubomgomo yama-rate zinikwe isaphulelo sesikhashana sika-75% isikhathi esiyizinyanga eziyisithupha noma ingxenye yaleso sikhathi.
- (iii) Ukuthi emva kokufakwa kwezicelo, zavunywa, lezi zakhiwo ziphinde zinikwe esinye isaphulelo sesikhashana sika-75% njengalokhu kuchaziwe ku-7.11.2 wenqubomgomo yama-rates isikhathi esingeke seqe ezinyangeni eziyisithupha inqobo uma lesi sicelo senziwe zingakapheli izinsuku ezingamashumi amane nanhlanu (45) ngaphambi kokuphela kwezinyanga eziyisithupha.
- (iv) Ukuthi lesi saphulelo sinikezwe maqondana nomkhakha wesakhiwo ngaphambi kokuba silimale.
- (v) Ukuthi uMkhandlu unganquma ukuthi isaphulelo sinikezwe maqondana nesibhicongo njengalokhu kuchaziwe ku-7.11.7 wenqubomgomo yama-rates. Maqondana nalokhu sivunywe isaphulelo.

# 2.6 <u>Umhlaba ongakhiwe:</u>

Ukuthi kunikezwe isaphulelo sika-R30 000 enanini umhlaba ongakhiwe ongadayiswa ngalo endaweni engale komngcele wendawo ehlinzekwe ngezidingo zikaMasipala kanjengoba ichaziwe kwinqubomgomo yama-rate echitshiyelwe.

# 2.7 <u>Izakhiwo/umhlaba kaMasipala noma wezinhlaka zikaMasipala</u>

- i. Ukuthi wonke umhlaba kuMasipala ungakhokhiswa ama-rate, ngaphandle kwemisebenzi yohwebo kanye nomhlaba nezakhiwo zikaMasipala lapho uMasipala enze khona isivumelwano nomunye umuntu, esisho okwahlukile kulokhu.
- **ii.** Ukuthi isaphulelo sika-63% siyaphasiswa maqondana nama-rate i-International Convention Centre okufanele iwakhokhele uMasipala.

# 2.8 <u>Iziqiwu nezindawo zokongiwa kwemvelo</u>

Ukuthi emva kokufakwa kwezicelo, zavunywa, iziqiwu nezindawo zokongiwa kwemvelo zingakhokhiswa ama-rates.

# 2.9 Ukuthuthukiswa komnotho

- 2.9.1 Okukukhuthaza ukuthuthukiswa komnotho okusebenzeayo maqondana nezivumelwano zokuxegiselwa isibopho sokukhokha ama-rate ezenziwa eminyakeni yezimali ka-2015-2016 kuya ku-2019-2020 ngaphansi kwemibandela yeNdima 14.1-14.6 yenqubomgomo yama-rate, njengokuba ichitshiyelwe-
  - (i) <u>Intuthuko yohlobo olubizwa nge-Greenfield Development ezindaweni</u> ezihlonziwe ezibekwe eqhulwini:

Ukuthi yonke intuthuko engeyona eyendawo yokuhlala ezindaweni ezihlonziwe ezibekwe eqhulwini, kanjengoba zichazwe kwinqubomgomo yokukhuthaza intuthuko, zizoqhubeka nokuthola isaphulelo esingeqile kumahluko ophakathi kwesilinganiso erandini somhlaba ongakhiwe kanye naleso salokho okuhloswe ukuba lowo mhlaba usetshenziselwe kona kuze kufike isikhathi lapho lezi zivumelwano siphelelwa yisikhathi noma zinqanyulwa.

(ii) <u>Intuthuko yohlobo olubizwa nge-Brownfield Development ezindaweni</u> ezihlonziwe ezibekwe eqhulwini:

Ukuthi yonke intuthuko engeyona eyendawo yokuhlala ezindaweni ezihlonziwe ezibekwe eqhulwini, kanjengoba zichazwe kwinqubomgomo yokukhuthaza ukuthuthukiswa komnotho, zizoqhubeka nokuthola isaphulelo esibalwa ngenani lentuthuko kanjengoba kukhonjisiwe kuleli thebula elilandelayo kuze kufike isikhathi lapho lezi zivumelwano ziphelelwa yisikhathi noma zinqanyulwa:

INANI LENTUTHUKO R (MILLIONS)	ISAPHULELO ENTELENI EKHOKHWAYO NGAMAPHESENTI
0 - 50	15%
51 - 150	25%
151 - 300	50%
301 nangaphezulu	65%

2.9.2 Okuvisipesheli kokukhuthaza utshalomali 2021-2022:

Ukuthi kweyame ekuhlangabezaneni nezidingo ezibekwe kwinqubomgomo yokukhuthaza ukuthuthukiswa komnotho, ifundwa, lapho kufanele khona, nenqubomgomo yama-rate, isaphulelo singavunyelwa kulezi zigaba ezilandelayo zotshalomali (okungamanani okutshala imali, imisebenzi edaliwe, imikhakha eqondiwe, ukubekwa eqhulwini kwezindawo). Isaphulelo kuzoba esendawo ngayinye ekwigreenfield ne-brownfield ezindaweni zohwebo, izimboni kanye nalezo ezisetshenziselwa imisebenzi eminingi.

Isaphulelo esiphezulu kunazo zonke esihlangavunywa sesihlangene yisibalo esiphakathi samaphesenti akhe lokhu okubhekwayo okuleli thebula elilapha ngenzansi:

UHLOBO	OKUBHEKWAYO	INANI LOTSHALOMALI	IPHESENTI ELIPHEZULU LESAPHULELO
Inani lotshalomali	Utshalomali olusha ekwakhiweni kwanoma yisiphi isakhiwo semboni noma sebhizinisi	R0 – R299 million; noma	20%
Imisebenzi edaliwe	Imisebenzi edaliwe ngemuva kokuphothulwa komsebenzi wokwakha kunoma yiluphi utshalomali kunoma yimuphi umkhakha iminyaka emithathu.	Sekubalwe konke	10%
	<ul> <li>Imisebenzi engu-50-250</li> <li>Imisebenzi engama 251- 500 nangaphezulu</li> </ul>		20%
Imikhakha eqondiwe	Utshalomali emikhakheni eqondiwe kanjengoba ichaziwe embhalweni wesu likaMasipala lokukhuliswa komnotho lika-2021-2022 kuya 2026-2027	Sekubalwe konke	40%
Ukubekwa eqhulwini kwezindawo:  Izindawo ezihlonzelwe intuthuko, ezazingamalokishi; ezolindela, nezenzelwe ukukhuthaza intuthuko enkabeni	Utshalomali ezindaweni eziseqhulwini. Njengoba kuchaziwe kwipulani kaMasipala yokuthuthukiswa kwezindawo kanye nesu lokuthuthukiswa komnotho lika-2021-2022 kuya 2026-2027	Sekubalwe konke	20%

yedolobha		
naseduzane kwayo.		

- (iii) Le nqubomgomo yokukhuthaza utshalomali ngeke isetshenziswe ngendlela ebhekelela nesikhathi esesidlulile kepha konke ukuxegiselwa okukhulunywa ngakho lapha kuzosebenza kusukela ngosuku okuvunywe ngalo.
- (iv) Le nqubomgomo ngeke isebenze maqondana nezakhiwo zokuhlala ezingahlonziwe njengengxenye yesu likaMasipala lokukhuthaza izakhiwo ezindaweni ezithile.

# 2.10 Izindawo ezikhokha ama-rate ayisipesheli

- (i) Ukuthi izindawo ezizokhokha ama-rate ayisipesheli kanjengoba zishiwo kwiSengezo A ziyaqashelwa.
- (ii) Ukuthi maqondana nalezi zindawo ezikhokha ama-rate ayisipesheli ama-rate engeziwe kanjengoba kukhonjisiwe kwiSengezo A ayavunywa futhi ayabizwa (ngaphandle kwanoma yiziphi ezingakhishwa kulokhu kugunyazwa kanjengoba kuchaziwe kwinqubomgomo yama-rate) maqondana nomkhakha ngamunye wesakhiwo esingaphakathi kwemingcele yendawo ekhokha amarate ayisipesheli.
- (iii) Ukuthi maqondana nezinhloso ze**Ndima 9** yenqubomgomo yama-rate emayelana nezidingo zokuklanywa kwendawo entsha njengezokhokha ama-rate ayisipesheli, inani lesakhiwo selilonke okungeke kwaba ngaphansi kwalo libe uR400 Million (Izigidi Ezingamakhulu Amane zamaRandi).

# 2.11 <u>Izakhiwo zamanxusa</u>

Ukuthi izakhiwo zamanxusa amazwe angaphandle ziklanywe amanani bese kuthi amarate azo abizwe eMnyangweni Wezobuhlobo Nokubambisana Namazwe Angaphandle ngaphansi komthetho iDiplomatic Immunities and Privileges Act, 2001 (uMthetho 37 ka-2001).

# 2.12 <u>Izakhiwo ezibizwa ngama-Green Certified Building</u>

Emuva kokuba kufakwe isicelo futhi uMkhandlu wasamukela leso sicelo, zonke izakhiwo ezikuMasipala okungezona ezokuhlala, njengoba kushiwo kwiNqubomgomo ebizwa nge-Green Building Incentive Policy yoMkhandlu ifundwa neNqubomgomo yama-rate zizothola izaphulelo ngale ndlela engezansi onyakeni wezimali ka-2021/2022:

# (a) GREEN STAR

Isitifiketi	Incazelo	Isaphulelo	Iminyango ethintekayo
	Okuwumgomo: Isitifiketi	Isaphulelo sibalwa	Revenue Management Unit
	sezinkanyezi eziwu-6,	ngentela yesakhiwo	kanye ne-Development
	okungamaphuzu angaphezulu	okufanele ikhokhwe:	Planning, Management &
	kuka-75, angabi ngaphansi	Okuwumgomo: 35%	Environment Unit.
	kuka-14 awe-ENE 1.	wesaphulelo.	
	Okunye kokwengeza: 1. 6	Okunye kokwengeza:	
6 Star	wamaphuzu noma ngaphezulu	1. Okokwengeza 3%;	
o Star	emkhakheni wenhlalakahle	kanye/noma	
	nesimomnotho somphakathi,	2. Okokwengeza 2%.	
	kanye/noma		
	2. 3 wamaphuzu noma		
	ngaphezulu emkhakheni		
	wezindlela ezintsha zokwenza		
	izinto.		
	Okuwumgomo: Isitifiketi	Isaphulelo sibalwa	Revenue Management Unit
	sezinkanyezi eziwu-5,	ngentela yesakhiwo	kanye ne-Development
	okungamaphuzu aphakathi	okufanele ikhokhwe:	Planning, Management &
	kuka 60 no-74, angabi	Okuwumgomo: 20%	Environment Unit.
	ngaphansi kuka-8 awe-ENE 1.	wesaphulelo.	
	Okunye kokwengeza: 1. 12	Okunye kokwengeza:	
5 Star	wamaphuzu noma ngaphezulu	1. Okokwengeza 6%;	
	emkhakheni wenhlalakahle	kanye/noma	
	nesimomnotho somphakathi,	2. Okokwengeza 4%.	
	kanye/noma		
	2. 5 wamaphuzu noma		
	ngaphezulu emkhakheni		
	wezindlela ezintsha zokwenza		
	izinto.	T 1 1 1 1 1 1	
		Isaphulelo sibalwa	Revenue Management Unit
	sezinkanyezi eziwu-4,		kanye ne-Development
	okungamaphuzu aphakathi		Planning, Management &
4.04	kuka 45 no-59, angabi	Okuwumgomo: 9%	Environment Unit.
4 Star	ngaphansi kuka-4 awe-ENE 1.	wesaphulelo.	
	Okunye kokwengeza: 1. 12	Okunye kokwengeza:	
	wamaphuzu noma ngaphezulu	1.6% wokwengeza	
	emkhakheni wenhlalakahle		
	nesimomnotho somphakathi.		

# (b) EDGE

-				
	Isitifiketi	Incazelo	Isaphulelo	Iminyango ethintekayo

	Okuwumgomo:	Isaphulelo	sibalwa	Revenue	Management	Unit
	Izakhiwo zokuhlala	ngentela	yesakhiwo	kanye	ne-Develop	ment
	kufanele ugesi	okufanele i	ikhokhwe:	Planning,	Management	&
	eziwusebenzisayo	Okuwumg	omo: 35%	Environme	ent Unit.	
	wehle ngo-20% noma	wesaphule	lo.			
	ngaphezulu (ngaphansi					
	komgomo					
Edge	wemithethonqubo					
	yezokwakha					
	kazwelonke), amanzi					
	anciphe ngo-20%,					
	nempahla okwakhiwe					
	ngayo inciphe ngo-					
	20%, njangokukhomba					
	kwethuluzi le-EDGE.					

# 2.13 <u>Ukungeniswa kwama-rates kancane kancane</u>

Ukuthi ama-rate omhlaba womuntu owuthole ngaphansi kohlelo lokubuyiselwa kwamalungelo omhlaba noma otholwe yizindlalifa zakhe, kufanele, emva kweminyaka eyishumi kusukela osukwini okwabhaliswa ngalo itayitela lalowo mhlaba egameni lalowo muntu ehhovisi okubhaliswa kulona amatayitela obunikazi bomhlaba, afakwe kancane kancane iminyaka yezimali emithathu elandelanayo.

# 2.14. <u>Imali ewumgomo ebizwa imizi inani layo eliklanywe langaphansi kuka-R230 000</u> kanye nazakhiwo eziyimijondolo ezihlinzekwe ngamanzi nezindlu zangasese

Ukuthi kwenziwe ucwaningo ngemali ewumgomo engase ibizwe maqondana nemizi inani layo eliklanywe langaphansi kuka-R230 000 kanye nazakhiwo eziyimijondolo ezihlinzekwe ngamanzi nezindlu zangasese.

### 2.15. Usuku okuzoqala ngalo ukusebenza kwama-rate anqunywe lapha

Ama-rates angunywe lapha azoqala ukusebenza mhla ka-1 Julayi 2021.

### 2.16. Usuku lokugcina lokukhokha ama-rate:

- (i) Lapho ama-rate ekhokhwa kancane kancane ngenyanga, lokho kukhokha kuyokuba amancozuncozu ayishumi nambili (12) alinganayo noma acishe alingane okufanele akhokhwe zingakapheli izinsuku ezingama-21 kusukela osukwini lwe-akhawunti.
- (ii) Lapho ama-rate ekhokhwa ngonyaka usuku lokugcina lokukhokha umhla ka 31 Okthoba 2021, ngaphansi kombandela wokuthi uma kwenzeka lolu suku luba ngeSonto noma ngeholide, inkokhelo iyokwenziwa ngosuku lokugcina

lokusebenza, ngaphambi kwalelo Sonto noma iholide.

# 2.17. Imali ekhokhwa abasilele emuva nokukhokhela isikweleti sama-rate:

Ukuthi imali yezindleko ekhokhiswa abasilele emuva nokukhokhela isikweleti samarate okukhulunywa ngayo eSigabeni 9.8 senqubomgomo yokulawula nokuqoqa izikweleti inqunywe yaba u-10%. Ukuqoqwa kwemali ekweletwayo kuzoba kanjengokulawula kwenqubomgomo kaMasipala eyaphasiswa yokulawula nokuqoqa izikweleti.

# 2.18. <u>Inzalo ezikweletini</u>

Ukuthi inzalo ezofakwa kuma-akhawunti asilele emuva nokukhokhelwa kusukela mhla ka 1 Julayi 2021 kuzoba yileyo enqunywe nguMthethonqubo 9 ngaphansi kwemithethonqubo ebizwa nge-Municipal Property Rates Regulations, ka-2006.

# **ISENGEZO A – 2021/2022**

# AMA-RATE OKWENGEZA AKHOKHWA EZINDAWENI EZIBIZWA AMA-RATE AYISIPESHELI (FUNDA U-2.10)

Izindawo ezibizwa ama-rate ayisipesheli	Imizi	Amabhizinisi nohwebo	Izimboni	Umhlaba ongakhiwe	Owolimo	Ongagunyaziwe/ Oshiywe wodwa	Ingqalasizinda yomphakathi
a) Indawo ezungezwe uMonty Naicker, Dorothy Nyembe, Anton Lembede no-Dr Yusuf Dadoo Streets (Enkabeni yedolobha).	0,001666	0,003779	0	0	0		
b) Indawo ezungezwe uSoldiers Way, Dr AB Xuma Road, Florence Nzama Street no- Bram Fischer Road (Endaweni yamabhizinisi eseNyakatho- Mpumalanga).	0	0,000629	0,000812	0,001244	0		
c) Indawo ezungezwe uDorothy Nyembe Street, Margaret Mncadi Avenue, Beach Walk no-Anton Lembede Street (Endaweni yamabhizinisi eseNyakatho-Mpumalanga).	0	0,000629	0,000812	0,001244	0		
d) Indawo ezungezwe uSoldiers Way, Bram Fischer Road, Sylvester Ntuli, KE Masinga no-Archie Gumede (Place) Roads (Endaweni yamabhizinisi eseNyakatho- Mpumalanga).	0	0,000629	0,000812	0,001244	0		
e) Indawo ezungezwe u-OR Tambo Parade, Dr Pixley KaSeme Street Mall, Rutherford no-Gillespie Streets (Indawo yaseSouth Beach).	0,002376	0,005387	0	0.010652	0		
f) Umhlanga Promenade Precinct ozungezwe u-Ocean Way (ngaseNingizimu), Lot 430 (ngaseNyakatho), Lagoon Drive (ngaseNtshonalanga) nolwandle (ngaseMpumalanga).	0,001099	0,002491	0	0,004926	0		
g) Indawo ezungezwe uBurlington Road, Burlington Drive, Nagel Road, Windsor Road, Midmar Road no- Henley Road.	0,003107	0,007045	0	0	0,01393	0	0

h) Umhlanga Village ozungezwe u-Flamingo Lane, Ocean Way, Lagoon Drive, McCauland Crescent, Weaver Crescent no- Ruth First Highway.	0	0,002932	0	0	0		
i) Giba Gorge ezungezwe u-N3 Highway (ngaseNingizimu), Reservoir Road, Jan Smuts Avenue, Galloway Lane, Mountbatten Place, Alexander Drive, King Cetshwayo Highway (ngaseMpumalanga), Portion 157 kaClifton (ngaseNyakatho) kuya kuSaint Helier Road (ngaseNtshonalanga).	0,000479	0	0	0,002148	0,00012		
j) UMaytime Community ozungezwe u-M13 Highway, Woodside Avenue, Haygarth Road, Abrey Road, Msonti, Quilhall Lane, Alexander Avenue, Mtonbi no-Victory Road.	0,002869	0,006505	0	0,012863	0		
k) Indawo eyakhiwe uFlorida Road, kusuka kuLillian Ngoyi Road kuya eMitchell's Park, kubandakanya nezakhiwo ezisezinhlangothini zombili zikaFlorida Road.	0	0,007465	0	0	0	0	
I) IWestville Perth West, ekakwe uGlencairn Close ngasentshonalanga, uStanley Teale Road ngaseningizimu, uRobert Herrick Avenue ngasenyakatho bese kuthi umngcele ongasempumalnga ube noLinford Place noDrayton Place eWestville.	0,003522		0	0,003522			0
m) Glenwood, ekakwe uHelen Joseph Road, King Dinuzulu Road, Berea Road, Turners Avenue, Che Guevara Road, Moore Road, Clark Road noBulwer Road.	0	0,004509	0,005819				

# **MUNICIPAL NOTICE 50 OF 2021**

Notice No. 001 08 June 2021

MUNICIPAL NOTICE No. R001 of 2021

# **MSUNDUZI MUNICIPALITY**

# RESOLUTION IN LEVYING PROPERTY RATES FOR THE FINANCIAL YEAR

### 1 JULY 2021 TO 30 JUNE 2022

Notice is hereby given in terms of Section 14(1) and (2) of the Local Government Municipal Property Rates Act, 2004; that at its meeting of 31<sup>st</sup> May 2021, the Council resolved by way of Council resolution, to levy the rates on property reflected in the schedule below with effect from 1 July 2021

Category of Property	Rate Ratio	Cent amount in the Rand rate determined for the relevant property category
Vacant Land Property - No rebate granted	1:1.8	0.0252
Unauthorised Use (inclusive of surcharges)	1:3	0.0433
Residential Property	1:1	0.0139
Commercial Property	1:1.76	0.0244
Industrial Property	1:1.76	0.0244
Specialised Property	1:1.76	0.0244
Agricultural Property	1:0.25	0.0034
Public Service Infrastructure	1:0.25	0.0034
Rural Communal Property	1:1.36	0.0189
Sectional Title Garages - Separately Registered	1:1	0.0139
Mining	1:1.76	0.0244
Public Benefit Organisations	1:0.25	0.0034
Additional Rebate		100%
Public Service Property	1 : 1.76	0.0244

Multipurpose Property applicable tariff will be charged in respect of the combinations of categories above.

In terms of Section 26 and 27 of the Local Government: Municipal Property Rates Act 6 of 2004, the final date by which each monthly instalment is payable, has been fixed as follows

Instalment	Final Date
July 2021	31 August 2021
August 2021	30 September 2021
September 2021	31 October 2021
October 2021	30 November 2021
November 2021	31 December 2021
December 2021	31 January 2022
January 2022	28 February 2022
February 2022	31 March 2022
March 2022	30 April 2022
April 2022	31 May 2022
May 2022	30 June 2022
June 2022	31 July 2022

### **EXEMPTIONS, REDUCTIONS AND REBATES**

#### **Residential Properties:**

# **Impermissible and Free Value Based Rebates**

No rates shall be levied on the market value of the first R15,000 of Residential Property.

A rebate of 100% will be granted on all Residential Property, from a value of R15, 001 to a value of R100, 000.

### Rebates in respect of a category of owners of property are as follows:

# **Aged Persons Occupier Owner Applicants:**

Only persons 60 years and over qualify. Total monthly income of all occupants and owners from all sources must not exceed R 4 972 p.m. Qualifying persons will receive a rebate of 40%

# **Child Headed Households:**

Maximum monthly income of all occupants and owners from all sources must not exceed R 4 972 p.m. Qualifying households will receive a rebate of 40%

### **Listed Buildings:**

Rates Rebate on Listed Buildings 40%

# Developers Rebate:

Rates Rebate on Vacant Land only subject to Council's Conditions

Year 1: 100% Year 2: 66% Year 3: 33%

Full details of the Council resolution and rebates, reductions and exemptions specific to each category of owners of properties or owners of a specific category of properties as determined through criteria in the municipality's rates policy are available for inspection on the municipality's offices, website (www.mmsunduzi.gov.za) and public libraries within the municipality's jurisdiction.

MR. M. KATHIDE
MUNICIPAL MANAGER
MSUNDUZI MUNICIPALITY
P.O. Box 261
3200 Pietermaritzburg
033 - 3923000

### MUNICIPAL NOTICE 51 OF 2021 UMUZIWABANTU LOCAL MUNICIPALITY



#### PUBLIC NOTICE CALLING FOR INSPECTION OF SUPPLEMENTARY VALUATION ROLL AND LODGEING OF OBJECTIONS

Notice is hereby given IN TERMS OF Section 49(1)(a)(i) of the Local Government Municipal Property Rates Act, of 2004 (Act No.6 of 2004), hereafter referred to as the "Act", that the supplementary valuation roll for the financial period, is open for public inspection.

An invitation is hereby made in terms of Section 49 (1) )(a)(i) of the Act that any owner of property or other person who desires to lodge an objection with the Municipal Manager in respect of any other matter reflected in, or omitted from, the supplementary valuation roll within the below mentioned period. Attention is specifically drawn to the fact that in terms of Section 50(2) of the Act an objection must be in relation to a specific property and not against the valuation roll as such.

The supplementary valuation roll is available for inspection for a period of 30 days from 14 May 2021 to 14 June 2021 at the municipal office as indicated below:

Umuziwabantu Municipal office and the public library on 10 Murchison Street, Harding

Please note the office hours are Mon – Fri, 08:00 to 16H00. In addition, the valuation roll is available on the municipal website: www.umuziwabantu.gov.za.

The form for the lodging of objection is obtainable at the above-mentioned municipal offices. The completed forms must be returned to the Municipal offices.

#### ISAZISO ESIQONDENE NOKUHLOLWA KOHLU OLUQUKETHE AMANANI EZINTELA EZIKHOKHELWA IMIZI NEZAKHIWO KANYE NOKUFAKWA KWEZIKHALAZO

Umphakathi uyaziswa kulandelwa umthetho oqondene nokuklanywa kwezimali zezintela ezikhokhelwa izakhiwo kanye nomhlaba kwisigaba 49(1)(a)(i) (Local Government Property Rates Act of 2004) ukuthi uhlu oluqukethe amanani entela yezindlu nezakhiwo isivulelekile.

Kumenywa bonke abanikazi bemihlaba kanye noma ubani ofisa ukufaka isikhalazo ngokomthetho kwisigaba 49(1)(a)(i),ofisa ukufaka isikhalazo ngokomthetho kwisigaba 50(2) isikhalazo singafakwa ngokomhlaba oqondene nothize kuphela hhayi ngohlu lwamanani entela ezindlu nezakhiwo ewonke

Ifomu liyatholakala kwihhovisi loMkhandlu Umuziwabantu kusukela 14 kuNhlaba 2021 kuya ku 14 kuNhlangulana 2021. 10 Murchison Street, Harding.

Sicela niqaphele ukuthi amahhovisi avuliwe kusukela ngoMsobuluko ukuya kuLwesihlanu ngo 08:00 kuya 16:00 ungawathola nakwiwebsite <a href="www.umuziwabantu.gov.za">www.umuziwabantu.gov.za</a>. Ifomu eseligcwalisiwe libuyiselwa kuledilesi ingaphezulu.

MR W.T. GUMEDE
MUNICIPAL MANAGER
UMUZIWABANTU LOCAL MUNICIPALITY

#### **MUNICIPAL NOTICE 52 OF 2021**

RESOLUTION ON LEVYING PROPERTY RATES IN TERMS OF SECTION 14 OF THE LOCAL GOVERNMENT: MUNICIPAL PROPERTY RATES ACT, 2004. (ACT NO. 6 of 2004).

03 June 2021

MUNICIPAL NOTICE NO: 17 of 2021-2022



## UMUZIWABANTU LOCAL MUNICIPALITY RESOLUTION LEVYING PROPERTY RATES FOR THE FINANCIAL YEAR 1 JULY 2021 TO 30 JUNE 2022

Notice is hereby given in terms of section 14(1) and (2) of the Local Government: Municipal Property Rates Act, 2004; that the Council resolved by way of council resolution number xxx, to levy the rates on property reflected in the schedule below with effect from 1 July 2021.

Category of property	Cent amount in the Rand determined for
	the relevant property category
Residential property	0.0131 c/R
Business and commercial property	0.0198 c/R
Industrial property	0.0198 c/R
Agricultural property	0.0033 c/R
Public service infrastructure property	0.0033 c/R
Public service purposes	0.0157 c/R

Communal Land	0.0131 c/R
Unauthorised Development Use	0.0131 c/R
Vacant Land	0.0136 c/R
Rates Interest percent	11%

Full details of the Council resolution and rebates, reductions and exclusions specific to each category of owners of properties or owners of a specific category of properties as determined through criteria in the municipality's rates policy are available for inspection on the municipality's offices, website (<a href="www.umuziwabantu.gov.za">www.umuziwabantu.gov.za</a>) and all public libraries.

Mr W.T. GUMEDE MUNICIPAL MANAGER UMUZIWABANTU LOCAL MUNICIPALITY 10 MURCHISON STREET; HARDING;

CONTACT: 039 4333500

#### **MUNICIPAL NOTICE 53 OF 2021**

Credit Control and Debt Collection By-Law 2021-2022

#### **UMUZIWABANTU MUNICIPALITY**



#### **CREDIT CONTROL & DEBT COLLECTION BY-LAWS**

Be it enacted by the Council of the Umuziwabantu Municipality, in terms of section 156(2) of the Constitution, 1996, read with section 98 of the Municipal Systems Act (Act 32 of 2000), as follows:

#### **ARRANGEMENT OF SECTIONS**

#### **Section**

- 1 Definitions
- 2 General provisions
- 3 Power of Council to recover costs
- 4 Service agreements
- 5 Arrears collection
- 6 Rates
- 7 Relaxation, waiver and differentiation
- 8 Reporting of defaulters
- 9 Repeal of Council's Credit Control By-laws
- 10 Offenses
- 11 Short title

#### 1. **DEFINITIONS**

For the purpose of these by-laws, unless the context indicates otherwise:

"Apparatus" includes a building, structure, pipe, pump, wire, cable, meter, machine or any fitting.

"Council" means a municipal council as referred to in section 157 of the Constitution.

"Credit Control" means all the functions relating to the collection of monies owed by ratepayers and users of municipal services.

"Customer Management" means the focusing on the client's needs in a responsive and pro-active way to encourage payment, thereby limiting the need for enforcement.

"Customer" means any occupier of any premises to which the Council has agreed to supply or is actually supplying services, or if there is no occupier, then the owner of the premises.

"Billing" means proper formal notification (invoicing) on a statement to each customer of amounts levied for assessment rates and services and the net accumulated balance of the account.

"Interest" constitutes a levy equal to service levies and is calculated at a rate determined by the Council on all service levies in arrears.

"Municipal Services" those services, rates and taxes reflected on the municipal account for which payments is required by Council.

"Municipal Account" shall include levies or charges in respect of the following services and/or taxes:

- (a) Electricity consumption;
- (b) Housing rental and instalments;
- (c) Sundry charges;
- (d) Refuse removal;
- (e) Sewerage services;
- (f) Rates and taxes charged in relation to the value of the premises;
- (g) Interest and collection charges;
- (h) Legal fees in terms of paragraph 3.2 of these bylaws.

"Defaulter" means those persons owing the Council in respect of taxes and/or service charges for a period of more than 40 (forty) days from date of account.

"Occupier" means any a person who occupies any premises or part thereof, without regard to the title under which he or she occupies.

#### "Owner" means:

- (a) The person in whom from time to time is vested the legal title to premises;
- (b) In a case where the person in whom the legal title is vested is insolvent or dead, or is under any form of legal disability whatsoever, the person in whom the administration of and control of such premises is vested as curator,

- trustee, executor, administrator, judicial manager, liquidator or other legal representative;
- (c) In any case where the Council is unable to determine the identity of such person, a person who is entitled to the benefit of such premises or a building thereon:
- (d) In the case of premises for which a lease of 30 years or more has been entered into, the lessee thereof;
- (e) In relation to:
  - a piece of land delineated on a sectional plan registered in terms of the Sectional Titles Act 1986 (Act 95 of 1986), and without restricting the above the developer or the body corporate in respect of the common property, or
  - (ii) a section as defined in such Act, the person in whose name such section is registered under a sectional title deed and includes the lawfully appointed agent of such a person;
- (f) Any legal person including but not limited to:
- a company registered in terms of the Companies Act, 1973 (Act 61 of 1973), Trust *inter vivos*, Trust *mortis causa*, a Closed Corporation registered in terms of the Closed Corporations Act, 1984 (Act 69 of 1984), a Voluntary Association;
- (ii) any Department of State;
- (iii) any Council or Board established in terms of any legislation applicable to the Republic of South Africa;
- (iv) any Embassy or other foreign entity.

"Premises" includes any piece of land, the external surface boundaries of which are delineated on:

- (a) A general plan or diagram registered in terms of the Land Survey Act, 9 of 1927 or in terms of the Deeds Registry Act, 47 of 1937; or
- (b) A sectional plan registered in terms of the Sectional Titles Act, 95 of 1986, which is situated within the area of jurisdiction of the Council.

"Chief Financial Officer" means a person appointed by the Council to manage, *inter alia*, the Council's financial administration and debt collection of the Council's debtors

#### 2. GENERAL PROVISIONS

#### 2.1 Notices and Documents

- (a) A notice or document issued by the Council in terms of these by-laws shall be deemed to be duly issued if it is signed by an officer authorized by the Council;
- (b) If a notice is to be served on a person in terms of these by-laws, such service shall be effected by:
  - delivering the notice to him or her personally or to his or her duly authorized agent;
  - (ii) by delivering the notice at his or her residence or place of

employment to a person apparently not less than sixteen years of age and apparently residing or employed there;

- (c) If he or she has nominated an address for legal purposes, by delivering the notice to such an address;
- (d) Registered or certified post addressed to his or her last known address;
- (e) In the event of a body corporate, by delivering it at the registered office or the business premises of such body corporate;
- (f) If service cannot be effected in terms of paragraphs (b) to (e) by affixing it to the principal door of entry to the premises, or placing it to a conspicuous place on the land to which it relates.

#### 2.2 Authentication of documents

- (a) Every order, notice of other document requiring authentication by the Council shall be sufficiently authenticated, if signed by the Municipal Manager or by a duly authorized officer of the Council, such authority being conferred by resolution of the Council or by a by-law or regulation;
- (b) Delivery of a copy shall be deemed to be delivery of the original.

#### 2.3 Full and final settlement of an amount

- (a) The Chief Financial Officer shall be at liberty to appropriate monies received in respect of any of its municipal services it deems fit;
- (b) Where the exact amount due and payable to the Council has not been paid in full, any lesser amount tendered to and accepted by any Council employee, except the Chief Financial Officer and/or his/her fully authorized delegate, shall not be deemed to be in final settlement of such an amount;
- (c) The provisions in 2.3(a) above shall prevail notwithstanding the fact that such lesser payment was tendered and/or accepted in full settlement;
- (d) The Chief Financial Officer and/or his/her delegate shall consent to the acceptance of such a lesser amount in writing.

#### 2.4 Interest charges

Interest on arrears outstanding after the due date, will be charged in accordance with Section 64 (2) of the Municipal Finance Management Act (Act 56 of 2003), as set in the Tariff of Charges as approved annually in the setting of the budget, in accordance with Section 24 (2) (c) (ii) of the Municipal Finance Management Act.

#### 2.5 Prima facie evidence

A certificate reflecting the amount due and payable to the Council, under the hand of the Municipal Manager, or suitably qualified person authorized by the Municipal

Manager, shall upon mere production thereof be accepted by any court of law as prima facie evidence of the indebtedness.

#### 3. POWER OF COUNCIL TO RECOVER COSTS

#### 3.1 Dishonoured payments

Where any payment made to the Council is later dishonoured by the bank, the Council may levy such costs and administration fees against an account of the defaulting debtor in terms of the Council's tariff provisions.

#### 3.2 Legal fees

All legal costs, including attorney-and-own-client costs incurred in the recovery of amounts in arrears shall be levied against the arrears account of the debtor.

#### 3.3 Cost to remind debtors of arrears

For any action taken in demanding payment from the debtor or reminding the debtor, by means of telephone, fax, email, letter or otherwise, that his/her payments are due, a penalty fee may be levied against the account of the debtor in terms of the Council's tariff provisions.

#### 3.4 Disconnection fees

Where any service is disconnected as a result of non-compliance with these by-laws by the customer, the Council shall be entitled to levy and recover the standard disconnection fee as determined by the Council from time to time from the user of the services.

#### 3.5 Accounts

A municipality may:

- (a) Consolidate any separate accounts of persons liable for payments to the municipality;
- (b) Credit any unspecified payment by such a person against any account of that person; and
- (c) Implement any of the debt collection and credit control measures provided for in these by-laws in relation to any arrears on any of the accounts of such a person.

#### 4. SERVICE AGREEMENT

4.1 No supply of electricity services shall be given unless and until application has been made and a service agreement, in the Council's prescribed form in the format or as close as possible to the format reflected in Schedules 1A (Household Consumers) and 1B (Business Consumers), has been entered into and a deposit as security

equal to an amount and in the form of either cash or a bank guarantee as determined by the Council from time to time, has been paid in full.

4.2 Termination of the services agreement must be in writing to the other party of the intention to do so.

#### 5. ARREARS COLLECTION

#### 5.1 Credit Control Policy

The Council shall have a written policy on credit control and debt collection, which provides for:

- (a) Credit control procedures and mechanisms;
- (b) Debt collection procedures and mechanisms;
- (c) Provision for indigent debtors that is consistent with its rates and tariff policies and any national policy on indigents;
- (d) Interest on arrears;
- (e) Extensions of time for payment of accounts;
- (f) Termination of services when payments are in arrears;
- (g) In determining its policy the Council may differentiate between categories of person, clients, debtors and owners, as it may deem appropriate.
- (h) Unauthorised consumption and theft damages

#### 5.2 Power to disconnect supply of services

- (a) The Council may disconnect the supply of electricity, or discontinue any other service to any premises whenever a user of any service:
  - (i) fails to make full payment on the due date or fails to make acceptable arrangements for the repayment of any amount for services, rates, or taxes:
  - (ii) fails to comply with a condition of supply imposed by the Council;
  - (iii) obstructs the efficient supply of electricity, or any other municipal services to another customer;
  - (iv) supplies such municipal service to a customer who is not entitled thereto or permits such service to continue;
  - causes a situation which in the opinion of the Council is dangerous or a contravention of relevant legislation;
  - (vi) is placed under provisional sequestration, liquidation or judicial management, or commits an act of insolvency in terms of the Insolvency Act no 24 of 1936;
  - (vii) if an administration order is granted in terms of section 74 of the Magistrates Court Act, 1944 (Act 32 of 1944) in respect of such user;
- (b) The Council shall reconnect supply of any of the discontinued services only after the full amount outstanding amounts, including the costs of such disconnection and reconnection, if any, have been paid in full, or any other condition or conditions of the Council's Credit Control Policy, as it may deem fit, have been complied with.
- (c) The right to disconnect or terminate a service due to non-payment for any other service or assessment rate, shall be in respect of any service rendered by
  - Council, and shall prevail, notwithstanding the fact that payment has been

- made in respect of any specific service, and shall also prevail notwithstanding the fact that the person who entered into agreement for supply of services with the Council and the owner, are different entities or persons, as the case may be.
- (d) The right to disallow the sale of prepaid electricity due to non-payment of other services.

#### 5.3 Power of entry and inspection

- (a) A duly authorized representative of the Council may for any purpose related to the implementation or enforcement of these by-laws, at all reasonable times or in an emergency at any time, enter premises, request information and carry out such inspection and examination as he or she may deem necessary, and for purposes of installing or repairing any meter or service connection for reticulation, or to disconnect, stop the provision of any service.
- (b) If the Council considers it necessary that work be performed to enable an officer to perform a function referred to in (a) above properly and effectively, it may:
  - by written notice require the owner or occupier of the premises, at his or her own expense, to do specified work within a specified period; or
  - (ii) if in its opinion the situation is a matter of urgency, without prior notice, do such work or cause it to be done at the expense of the owner.
- (c) If the work referred to in (b) above is carried out for the sole purpose of establishing whether a contravention of these by-laws has been committed and no such contravention has taken place, the Council shall bear the expense connected therewith together with that of restoring the premises to their former condition.

#### 5.4 Arrangements to pay outstanding and due amount in consecutive instalment

- (a) A debtor may enter into a written agreement with the Council to repay any outstanding and due amount to the Council under the following conditions:
  - the outstanding balance, costs and any interest thereon shall be paid in regular and consecutive monthly instalments within a reasonable period of time, also taking into consideration the billing of future rates and services;
  - (ii) the written agreement has to be signed on behalf of the Council by a duly authorized officer.
- (b) Should any dispute arise as to the amount owing by an owner in respect of municipal services, the owner shall notwithstanding such dispute proceed to make regular minimum payments based on the calculation of the average municipal account for the preceding three months prior to the arising of the dispute and taking into account interest as well as the annual amendments of tariffs of the Council.

#### 5.5 Reconnection of services

The Chief Financial Officer shall authorize the reconnection of services or reinstatement of service delivery after satisfactory payment and/or arrangement for payment has been made according to the Council's Credit Control Policy.

#### 6. RATES

#### 6.1 Amount due for assessment rates

- (a) All assessment rates due by property owners are payable by the due date as determined by Council.
- (b) Joint owners of property shall be jointly and severally liable for payment of assessment rates.
- (c) Assessment rates will be levied in equal monthly instalments, as determined by council, or in one annual payment, as per a written agreement.
- (d) Payment of assessment rates may not be deferred beyond the due date by reason of an objection to the valuation roll.

#### 6.2 Claim on rental for assessment rates in arrears

The Council may apply to Court for the attachment of any rent due in respect of rateable property, to cover in part or in full any amount outstanding in respect of assessment rates for a period longer than three months after the fixed date.

#### 6.3 Liability of company directors for assessment rates

Where a company, closed corporation or a body corporate in terms of the Sectional Titles Act, 1986 is responsible for the payment of any arrears amount to the Council, the liability of such entity shall be extended to the directors or members thereof jointly and severally, as the case may be.

#### 6.4 Disposed of Council's property and payment of assessment rates

- (a) The purchaser of Council property is liable for the payment of assessment rates on the property in respect of the financial year in which the purchaser becomes the new owner.
- (b) In the event that the Council repossesses the property, any outstanding and due amount in respect of assessment rates shall be recovered from the purchaser.

#### 6.5 Restraint of transfer of property

(a) A registrar of deeds or other registration officer of immovable property may not register the transfer of property except on production of a prescribed

#### certificate:

- (i) issued by the municipality in which that property is situated; and
- (ii) which certifies that all amounts due in connection with that property for municipal service fees, surcharges on fees, property rates and other municipal taxes, levies and duties have been fully paid.
- (b) In the case of the transfer of immovable property by a trustee of an insolvent estate, the provisions of this section are subject to section 89 of the Insolvency Act, 1936 (Act No. 24 of 1936).
- (c) An amount due for municipal service fees, surcharges on fees, property rates and other municipal taxes, levies and duties is a charge upon the property in connection with which the amount is owing and enjoys preference over any mortgage bond registered against the property.

#### 6.6 Assessment rates payable on municipal property

- (a) The lessee of municipal property is responsible for payment of any general assessment rates payable on the property for the duration of the lease, as if he
  - is the owner of such property.
- (b) The Chief Financial Officer may elect to include the assessment rates in respect of a property in the rent payable by the lessee, instead of billing it separately as in the case of owners of properties.

#### 7. RELAXATION, WAIVER AND DIFFERENTIATION

- 7.1 The Council may differentiate between different categories of properties, different categories of owners, users of services, customers, debtors, taxes, services, service standards and other matters.
- 7.2 The Council may, in a specific instance and for a particular owner or customer, relax or waive in writing the requirements of a provision of these by-laws.
- 7.3 Any such differentiation or relaxation shall be upon such conditions as it may deem fit to impose if it is of the opinion that the application or operation of that provision in that instance would be unreasonable.

#### 8. REPORTING OF DEFAULTERS

The Council may in its discretion through a duly delegated officer report such persons that owe the Council monies to bodies that collate and retain such information. The information that would be included in such a report shall be the available personal information of the defaulter, or in the event of a legal person, the available statutory details, including information pertaining to the responsible officers of such legal person.

#### 9. REPEAL OF COUNCIL CREDIT CONTROL BY-LAWS

The provisions of any by-law relating to the credit control and debt collection by the Council, are hereby repealed insofar as they relate to matters provided for in these bylaws;

provided that such provisions shall be deemed not to have been repealed in respect of any such by-law which has not been repealed and which is not repugnant to these by-laws on the basis as determined by the relevant by-laws.

#### 10. OFFENCES

- 10.1 A person who:
- (a) Fails to give the access required by an officer in terms of these by-laws;
- Obstructs or hinders an officer in the exercise of his or her powers or performance of functions or duties under these by-laws;
- (c) Uses or interferes with Council equipment or consumption of services supplied.

#### 11. SHORT TITLE

These by-laws shall be called Umuziwabantu Municipality Credit Control and Debt Collection By-Laws

#### 12. COMMENCEMENT

These by-laws come into effect on 01 July 2021.

#### 13. POLICY APPROVAL

- This policy has been considered and approved by the COUNCIL OF THE UMUZIWABANTU LOCAL MUNICIPALITY as follows:
- Resolution No:.....
- Approval Date: 28 May 2021

#### **UMUZIWABANTU MUNICIPALITY**



#### **PROPERTY RATES BY-LAWS**

UMUZIWABANTU MUNICIPALITY, hereby, in terms of section 6 of the Local Government: Municipal Property Rates Act, 2004, has by way of Council Resolution adopted the Municipality's Property Rates By-Law set out hereunder.

Property Rates By-Laws 2021-2022

#### **PREAMBLE**

WHEREAS section 229(1) of the Constitution requires a municipality to impose rates on property and surcharges on fees for the services provided by or on behalf of the municipality.

AND WHEREAS section 13 of the Municipal Systems Act read with section 162 of the Constitution require a municipality to promulgate municipal by-laws by publishing them in the gazette of the relevant province.

AND WHEREAS section 6 of the Local Government: Municipal Property Rates Act, 2004 requires a municipality to adopt by-laws to give effect to the implementation of its property rates policy; the by-laws may differentiate between the different categories of properties and different categories of owners of properties liable for the payment of rates;

NOW THEREFORE BE IT ENACTED by the Council of the Umuziwabantu Municipality, as follows:

#### 1. **DEFINITIONS**

In this by-law, any word or expression to which a meaning has been assigned in the Local Government: Municipal Property Rates Act, 2004 (Act No. 6 of 2004), shall bear the same meaning unless the context indicates otherwise.

'Municipality' means Umuziwabantu Municipality

'Property Rates Act' means the Local Government: Municipal Property Rates Act, 2004 (Act No 6 of 2004);

'Rates Policy' means the policy on the levying of rates on rateable properties of the Umuziwabantu Municipality, contemplated in chapter 2 of the Municipal Property Rates Act.

#### 2. OBJECTS

The object of this by-law is to give effect to the implementation of the Rates Policy as contemplated in section 6 of the Municipal Property Rates Act.

#### 3. ADOPTION AND IMPLEMENTATION OF RATES POLICY

- 3.1. The Municipality shall adopt and implement its Rates Policy consistent with the Municipal Property Rates Act on the levying of rates on rateable property within the jurisdiction of the municipality; and
- **3.2.** The Municipality shall not be entitled to levy rates other than in terms of its Rates Policy.

#### 4. CONTENTS OF A RATE POLICY

The Rates Policy shall, inter alia:

Property Rates By-Laws 2021-2022

- Apply to all rates levied by the Municipality pursuant to the adoption of its Annual Budget;
- 4.2. Comply with the requirements for:
  - 4.2.1. the adoption and contents of a rates policy specified in section 3 of the Act;
  - 4.2.2. the process of community participation specified in section 4 of the Act; and
  - 4.2.3. the annual review of a Rates Policy specified in section 5 of the
- 4.3. Provide for principles, criteria and implementation measures that are consistent with the Municipal Property Rates Act for the levying of rates which the Council may adopt; and
- 4.4. Provide for enforcement mechanisms that are consistent with the Municipal Property Rates Act and the Local Government: Municipal Systems Act, 2000 (Act No. 32 of 2000).

#### 5. ENFORCEMENT OF THE RATES POLICY

The Municipality's Rates Policy shall be enforced through the Credit Control and Debt Collection Policy and any further enforcement mechanisms stipulated in the Act and the Municipality's Rates Policy.

#### 6. SHORT TITLE AND COMMENCEMENT

This By-law is called the Municipal Property Rates By-law, and takes effect on 1 July 2021.

#### **POLICY APPROVAL**

- This policy has been considered and approved by the COUNCIL OF THE UMUZIWABANTU LOCAL MUNICIPALITY as follows:
- Resolution No:......
- Approval Date: 28 May 2021

Tariff By-Law 2021-2022



#### **UMUZIWABANTU MUNICIPALITY**

Notice is hereby given in terms of section 13 of the Local Government: Municipal Systems Act, 2000 (Act 32 of 2000) that the Council of Umuziwabantu Municipality has made the bylaws set out hereunder:

#### **TARIFFS BY-LAWS**

**WHEREAS** section 75A of the Local Government: Systems Act, 2000 (Act 32 of 2000) authorizes a municipality to levy and recover fees, charges or tariffs in respect of any function or service of the municipality, and to recover collection charges and interest on any outstanding amount.

**AND WHEREAS** in terms of section 74(1) of the Systems Act, a municipal council must adopt and implement a tariff policy on the levying of fees for a municipal service provided by the municipality or by way of service delivery agreements which complies with the provisions of the Systems Act, the Local Government: Municipal Finance Management Act, 2003 (Act 56 of 2003) and any other applicable legislation.

**AND WHEREAS** in terms of section 75(1) of the Systems Act, a municipal council must adopt by-laws to give effect to the implementation and enforcement of its tariff policy.

**AND WHEREAS** in terms of section 75(2) of the Systems Act, by-laws adopted in terms of subsection 75(1) may differentiate between different categories of users, debtors, service providers, services, service standards and geographical areas as long as such differentiation does not amount to unfair discrimination.

**NOW THEREFORE** be it enacted by the Municipality of Umuziwabantu as follows:

#### 1. Interpretation

In this By-laws, unless the context otherwise indicates-

"Municipality" means the Umuziwabantu Municipality;

"tariff policy" means a tariff policy adopted by the Municipality in terms of the Systems Act and this By-laws;

"Constitution" means the Constitution of the Republic of South Africa, 1996 (Act 107 of 1996);

"Credit Control and Debt Collection By-laws and Policy" means the Municipality's Credit Control and Debt Collection By-laws and Policy as required by sections 96(b), 97

Tariff By-Law 2021-2022

and 98 of the Systems Act;

"Systems Act" means the Local Government : Municipal Systems Act, 2000 (Act 32 of 2000).

"tariff" means fees, charges, or any other tariffs levied by the Municipality in respect of any function or service provided by the Municipality, excluding rates levied by the Municipality in terms of the Local Government: property Rates Act, 2004 (Act 6 of 2004).

#### 2. Adoption and implementation of the tariff policy

- (2.1) The Municipality shall adopt and implement a tariff policy on the levying of fees for a Municipal service provided by the municipality or by way of service delivery agreements which complies with the provisions of the Systems Act, the Local Government: Municipal Finance Management Act, 2003 (Act 56 of 2003) and any other applicable legislation.
- (2.2) The Municipality shall not be entitled to impose tariffs other than in terms of a valid tariff policy.

#### 3. Content of tariff policy

The Municipality's tariff policy shall, inter alia:

- (3.1) apply to all tariffs imposed by the Municipality pursuant to the adoption of the Municipality's annual budget;
- (3.2) Reflect the principles referred to in section 74(2) of the Systems Act and specify any further principles for the imposition of tariffs which the Municipality may wish to adopt;
- (3.3) Specify the manner in which the principles referred to in section 74(2) are to be implemented in terms of the tariff policy;
- (3.4) specify the basis of differentiation, if any, for tariff purposes between different categories of users, debtors, service providers, services, service standards and geographical areas as long as such differentiation does not amount to unfair discrimination;
- (3.5) Include such further enforcement mechanism, if any, as the Municipality may impose in addition to those contained in the Credit Control and Debt Collection Bylaws and Policy;

#### 4. Enforcement of tariff policy

The Municipality's tariff policy shall be enforced through the Credit Control and Debt Collections By-laws and Policy and any further enforcement mechanisms stipulated in the Municipality's tariff policy.

#### 5. Short Title

This By-law shall be called the Tariffs By-laws of the Umuziwabantu Municipality, 2021.

Tariff By-Law 2021-2022

#### 6. Operative date

This By-law shall take effect on the date of publication in the KwaZulu Provincial Gazette

#### 7. Policy Approval

- This policy has been considered and approved by the COUNCIL OF THE UMUZIWABANTU LOCAL MUNICIPALITY as follows:
- Resolution No:.....
- Approval Date: 28 May 2021

**MUNICIPAL NOTICE 54 OF 2021** 

### UMUZIWABANTU LOCAL MUNICIPALITY



# OF COUNCIL AND COMMITTEES OF COUNCIL BYLAW

2021

### REVIEWED RULES AND ORDERS OF UMUZIWABANTU MUNICIPAL COUNCIL AND COMMITTEES OF THE COUNCIL BY- LAW

Be it enacted by the Council of the Umuziwabantu Local Municipality, in terms of section 156(2) of the Constitution of the Republic of South Africa, 1996, read with section 11(3)(m) of the Local Government: Municipal Systems Act, 2000 (Act No. 32 of 2000), as follows:

#### **ARRANGEMENT OF SECTIONS**

Section

#### **CHAPTER 1**

1. Definitions

### CHAPTER 2 APPLICATION AND INTERPRETATION OF RULES AND ORDERS

- 2. Application of these Rules and Orders
- 3. Interpretation of these Rules and Orders

### CHAPTER 3 FREQUENCY, ADMISSION OF PUBLIC ABD NOTICE OF MEETINGS

- 4. Council meetings
- 5. Admission of public
- 6. Notice to attend an ordinary council meeting
- 7. Special meetings
- 8. Service of notices and agenda
- 9. Non-receipt of notice

### CHAPTER 4 QUORUM

- 10. Quorum
- 11. Cancellation and adjournment in absence of quorum

### CHAPTER 5 ATTENDANCE

- 12. Attendance
- 13. Leave of absence
- 14. Non-attendance

### CHAPTER 6 ADJOURNMENT

- 15. Adjourned meeting
- 16. Continuation meeting

### CHAPTER 7 PROCEEDINGS

- 17. Speaker and chairpersons of meetings
- 18. Minutes
- 19. Order of business
- 20. Confirmation of minutes of previous meeting
- 21. Deputations
- 22. Reports
- 23. Motions
- 24. Questions
- 25. Supply of information to councillors
- 26. General matters of an urgent nature
- 27. Interpretation
- 28. In-committee

### CHAPTER 8 VOTING

- 29. Decisions by voting
- 30. Method of voting
- 31. Dissenting votes and Abstention

#### **CHAPTER 9**

#### REVOCATION OF COUNCIL AND COMMITTEE RESOLUTIONS

- 32. Revocation of council resolutions
- 33. Revocation of committee resolutions

#### **CHAPTER 10**

#### **DEBATE**

- 34. Opportunity to speak
- 35. Relevance
- 36. Length of speeches
- 37. Councillors to speak only once
- 38. Precedence of the speaker or chairperson
- 39. Points of order
- 40. Explanation

#### **CHAPTER 11**

#### **CONDUCT**

- 41. General conduct
- 42. Misconduct and Disorderly Conduct of a Councillor or persons other than Councillors

#### **CHAPTER 12**

#### **COMMITTEES**

- 43. Rules Committee
- 44. Own rules
- 45. The chairperson

### CHAPTER 13 PECUNIARY INTEREST

46. Declaration of pecuniary interest

### CHAPTER 14 BREACH AND SANCTIONS

- 47. Breach
- 48. Sanction

#### **CHAPTER 15**

### STANDING RULES AND ORDERS OF VIRTUAL MEETINGS OF UMUZIWABANTU LOCAL MUNICIPAL COUNCIL AND ITS COMMITTEES

### CHAPTER 16 GENERAL PROVISIONS

- 49. Suspension of a rule or order
- 50. Adoption as by-law
- 51. Repeal of existing Rules and Orders
- 52. Short title and commencement

#### **SCHEDULES**

Schedule 1 - CODE OF CONDUCT FOR COUNCILLORS

Schedule 2 - **DEFINITIONS** 

Schedule 3 - INFRINGEMENTS AND CIVIL FINES

Schedule 4 - CLARIFICATION: A POINT OF ORDER (SECTION 39)

Schedule 5 - PRIVILEGES AND IMMUNITIES

### CHAPTER 1 DEFINITIONS

#### **Definitions**

1. In these Rules and Orders, unless inconsistent with the context –

**Authorised Person**" means an official of the municipality authorised by the Municipal Manager to perform a specific task in terms of these Rules and Orders; "By-Law" means legislation passed by the council of a municipality;

"Calendar Day" means a twenty-four-hour day as denoted on the calendar;

"Chairperson" means a councillor elected in a permanent or acting capacity to control and conduct any meeting of a committee of council;

"Constitution" means the Constitution of the Republic of South Africa, 1996
"Council" means —

- (a) The Umuziwabantu Local Municipality, exercising its legislative and executive authority through its municipal council;
- (b) Its successor-in-title;
- (c) A structure or person exercising a delegated power or carrying out an instruction, where any power in these Rules and Orders has been delegated or sub-delegated, or an instruction given, as contemplated in section 59 of the Systems Act; and
- (d) A service provider fulfilling a responsibility under these Rules and Orders;

"Code of Conduct" means the Code of Conduct for Councillors contained in Schedule 1 to the Systems Act;

"Contact details" means a physical address, postal address, electronic mail address, telephone number, facsimile number, cellular phone number and any other links in terms of any form of technology.

"Councillor" means a member of the Umuziwabantu Local Municipal Council; "Day" means any ordinary day other than a Saturday, Sunday or Public Holiday, except where otherwise stated;

"Deputation" means a person or group of persons who wish to appear personally before the council or a committee of the council in order to address the council or committee of the council;

"Executive Committee" means the council's executive committee established in terms of section 43 of the Structures Act;

"In-Committee" means any council or committee meeting (whether conducted virtually or otherwise) at which the public and or officials of the municipality are excluded:

"Integrated Development Plan" means a single, inclusive and strategic plan for the development of the municipality and applicable in terms of Chapter 5 of the Systems Act;

"Mayor" means a cCuncillor elected as the mayor of the municipality in terms of section 48 of the Structures Act;

"Meeting" means a meeting of the council or any one of its committees;

"Municipality" means the Umuziwabantu Local Municipality established in terms of section 155(6) of the Constitution, 1996, and established by and under sections 11 and 12 of the Structures Act, read with sections 3, 4 and 5 of the KwaZulu-Natal Determination of Types of Municipality Act, 2000 (Act No. 7 of 2000);

"Municipal Asset" means any movable, immovable, corporeal, incorporeal, tangible and intangible property to which the municipality holds title;

"Municipal Manager" means the person appointed as municipal manager in terms of applicable legislation and includes any person acting in that capacity;

"Public" includes the media and means any person residing within the Republic of South Africa;

"Notice of Motion" means the instrument by which councillors may bring items on to the agenda of a council meeting in terms of section 23 of these Rules and Orders;

"Peace Officer" means any person declared as a Peace Officer in terms of the Criminal Procedure Act No. 51 of 1977;

"Point of Order" means the pointing out of any deviation from or anything contrary to, the conduct and or any other irregularity in the proceedings of a meeting;

"Precincts" means the council chamber and all places of meeting, the areas to which the public are allowed access and all other venues where the meetings of the council or a committee of the council are conducted:

"Public" includes the media and means any person residing within the Republic of South Africa:

"Service Delivery Agreement" means an agreement between a municipality and an institution or person mentioned in section 76(b) of the Systems Act in terms of which a municipal service is provided by that institution or person, either for its own account or on behalf of the municipality;

"Speaker" means the chairperson of the council elected in terms of section 36 of the Structures Act and includes any acting speaker when he or she is elected to perform the functions of the speaker;

"Structures Act" means the Local Government: Municipal Structures Act, 1998 (Act No. 117 of 1998);

"Systems Act" means the Local Government: Municipal Systems Act, 2000 (Act No. 32 of 2000);

"Rules" means these Rules and Orders;

"virtual meetings or sittings" mean meetings or sittings of Council or its Committees conducted by any form of technology.

"Table" means to submit a report or any official document to the council or a committee of council for consideration at a meeting of the council or a committee of council of which notice has been given in terms of these Rules and Orders.

### CHAPTER 2 APPLICATION AND INTERPRETATION OF RULES AND ORDERS

#### Application of this by-law these Rules and Orders

- 2.1 The rules of order contained herein apply to all meetings of the municipal council and any committee of the municipal council as well as any other committee of councillors established within the municipality, unless the terms of reference for a specific structure explicitly excludes the application of the rules for such structure.
- 2.2 These Rules and Orders governs the proceedings of the council and committees (including during virtual meetings convened by Council) of the council which bind and must be complied with by
  - (a) All councillors;
  - (b) Any member of the public while present in the precincts;
  - (c) Any deputation addressing the council or a committee of the council;
  - (d) Any municipal official of the municipality; and
  - (e) Traditional Leaders participating in Council and its committees in terms of section 81 of the Municipal Structures Act.

#### Interpretation of these Rules and Orders

3.1 Any interpretation of these Rules and Orders must be made having due regard to the supremacy of the Constitution, national, provincial and municipal legislation, the rule of law and the rules of natural justice.

- 3.2 The ruling of the speaker or chairperson with regard to the interpretation of this these Rules and Orders at a meeting of the council or committee of the council will, subject to sections 3.5 and 3.6, be final and binding.
- 3.3 The ruling of the speaker or chairperson with regard to the interpretation of these Rules at a virtual meeting of the Council or a committee of the council will be final and binding, subject to further applicable Rules and legislation.
- 3.4 The interpretation and the ruling of the speaker or chairperson on any of this these Rules and Orders must be recorded in the minutes of the council or committee meeting.
- 3.4 The municipal manager must keep a register of the rulings and legal opinions.
- 3.5 Any councillor may request the municipal manager, in writing within five (5) days from a ruling made in terms of section 3.2, to obtain clarity on the interpretation and ruling and to report to the council or committee of the council.
- 3.6 The council or committee of the council may after consideration of the report in terms of section 3(e) confirm, amend or substitute the ruling of the speaker or chairperson, subject to any rights which any third party may have accrued as a result of the ruling and all decisions effecting the rights of others must be in writing and reasons must be recorded of such decisions.
  - 3.7 These Rules in respect of the virtual meetings shall remain in force for at least the period of the National State of Disaster and may be extended beyond this period by the Municipal Council for application to all virtual meetings, from time to time thereafter.
  - 3.8 Where there is a conflict between Rules and Orders adopted by the Council (particularly for contact and virtual meetings) the applicable laws in this regard shall prevail in all (contact or virtual) meetings.

#### **CHAPTER 3**

#### FREQUENCY, ADMISSION OF PUBLIC AND NOTICE OF MEETINGS

#### **Council meetings**

- 4.1 The council must hold an ordinary meeting of the council not less than once in every three months.
- 4.2 The speaker must convene all meetings of the council in accordance with section 4.1 and subject to section 6.

#### **Admission of public**

- 5.1 All meetings of the council and those of its committees must be open to the public, and the council or committee of the council may not exclude the public from a meeting, other than when the council or committee, due to the nature of the business being transacted or when the disclosure of any matter may be prejudicial to the interests of the municipality, deems it reasonable and justifiable to do so having due regard to the principles of an open and democratic society.
- 5.2 The council or a committee of the council, may not for any reason whatsoever, exclude the public when considering, voting or noting any of the following matters—
  - (a) A draft by-law tabled in the council;
  - (b) A budget tabled in the council;
  - (c) The municipality's integrated development plan, or any amendment of the plan, or any amendment of the plan tabled in council;
  - (d) The municipality's performance management system, or any amendment of the system, tabled in council;
  - (e) The decision to enter into a service delivery agreement;
  - (f) Any reports on an award in terms of supply chain management policy;
  - (g) The disposal or acquisition of municipal capital asset;
  - (h) Any other matter prescribed by legislation.
- 5.3 The municipal manager must give notice to the public, in a manner determined by the council, of the time, date and venue of every ordinary meeting of the council or committee of the council and any special or urgent meeting of the

- council or committee of the council, except when time constraints make this impossible.
- 5.4 Members of the council together with members of the public attending any council or committee meetings must accord the meeting the dignity it deserves by dressing appropriately as per Rule 41(d) and must not wear any attire which could be ascribed to a political party

#### Notice to attend an ordinary council meeting

- 6.1 The speaker must convene meetings of the council, at least once every three months, through a duly signed "Notice of Council Meeting", stating the date, place and time of the meeting and accompanied by or containing the agenda of the proposed meeting.
- 6.2 Notice to attend a meeting in terms of section 6.1 must be given at least
  - (a) Five (5) calendar days prior to an ordinary meeting; and
  - (b) Two (2) calendar days prior to a special meeting.

#### **Special meetings**

- 7.1 The speaker must call a special meeting of the council
  - (a) For the purpose of pertinent or urgent council business; or
  - (b) At the request of a majority of the councillors of the municipality.
- 7.2 A special meeting must be held in compliance with section 6(2)(b) and in terms of section 7.1 (b) no later than four days from the date of receipt of a request.
- 7.3 A request for the calling of a special meeting, as contemplated in section 7(1) (b), must:
  - (a) Be signed by no less than fifty percent plus one of all councillors of the municipality; and
  - (b) Be accompanied by -
    - (i) A duly signed notice of motion; and
    - (ii) A written statement by the councillor signing the notice of motion giving reasons as to why the intended business of the special meeting is urgent and cannot wait for an ordinary meeting of the council.

(c) If the speaker fails to convene a meeting in terms of this section, the municipal manager must convene such meeting and conduct an election of an acting speaker in terms of section 41 of the Structures Act.

#### Service of notices and agenda

- 8.1 Notice to attend a meeting or any other official communication from the council, must be delivered to one of the following means
  - (a) A physical address within the area of jurisdiction of the municipality; or
  - (b) An e-mail address; or
  - (c) By a short message service:
  - Provided that contact details must be supplied by each councillor to the municipal manager in writing within two days of a councillor's election and, thereafter, whenever the councillor wishes to change either address and at which address the councillor will accept service and or receipt of any notice to attend a meeting and any other official communication from the council.
- 8.2 All documentation relevant to any council or committee meeting, except special meetings convened in terms of section 7, must be given to all councillors at least five (5) calendar days prior to an ordinary council or committee meeting and two (2) calendar days prior to a special council or special committee meeting.
- 8.3 All councillors must inform the speaker of any change of his contact details within three days of such change.
- 8.4 Subject to section 5.3, notice to attend a meeting must be displayed on the public notice boards of the municipality.

#### Non-receipt of notice

- 9.1 A councillor may request an investigation regarding the non-receipt of a notice to attend a meeting.
- 9.2 Non-receipt of a notice to attend a meeting will not affect the validity of any meeting or proceedings of council or any of its committees.

### CHAPTER 4 QUORUM

#### Quorum

- 10.1.1 Notwithstanding that there may be vacancies, the quorum of a council must be fifty percent plus one of the total number of councillors determined in accordance with the municipality's establishment notice, before a vote may be taken on any matter.
- 10.1.2 Subject to a quorum, the failure of any councillor to vote will not invalidate the proceedings of the council meeting.
- 10.2.1 Notwithstanding that there may be vacancies, most of the number of councillors appointed to a committee of council must be present at a meeting of the committee before a vote may be taken on any matter.
- 10.2.2 Subject to a quorum, the failure of any councilor to vote will not invalidate the proceedings of the committee meeting.

### Cancellation and adjournment in absence of quorum Cancellation

11.1 No meeting may take place, if no quorum is present fifteen minutes after the time at which a meeting was due to commence, unless it is unanimously agreed by the councillors present to allow further time not exceeding a further fifteen minutes for a quorum, where after if no quorum is present, the meeting must be cancelled.

#### Adjournment

- 11.2 If during discussion on an item at any meeting of council or any of its committees the attention of the speaker or chairperson is called to the number of councillors present, he or she must
  - (a) Count the councillors present;
  - (b) If it is found that there is no quorum, the speaker or chairperson must adjourn the meeting and allow an interval of fifteen minutes for a quorum to become present;

- (c) If a quorum becomes present after the adjournment then the meeting must continue;
- (d) If no quorum becomes present after the adjournment then the chairperson or speaker must forthwith adjourn the meeting.
- 11.3 When a meeting is adjourned as a result of no quorum, the meeting will be reconvened within seven days as a continuation meeting.

### CHAPTER 5 ATTENDANCE

#### **Attendance**

- 12.1 All councillors must punctually attend and remain in attendance at each meeting of the council and a committee of which that councillor is a member except when—
  - (a) Leave of absence is granted in terms of section 13;
  - (b) That councillor is required to withdraw in terms of section 46(b); or
  - (c) That councillor is absent with the permission of the speaker or chairperson.
- 12.2 Each councillor attending any meeting of the council or a committee of the council must sign an attendance register provided for that purpose.
- 12.3 The attendance register must be filed in the office of the municipal manager.
- 12.4 Any councillor who is entitled to leave of absence in terms of section 13 and no longer requires such leave, is entitled to attend, participate and vote in the meeting from which leave of absence was granted and sign the attendance register.

#### Leave of absence

- 13.1 Leave of absence must not be granted by the speaker or chairperson in such a manner that more than the number required for a quorum will at any one time be absent.
- 13.2 If a councillor -
  - (a) Is unable to attend a meeting of which notice had been given; or
  - (b) Is unable to remain in attendance at a meeting; or
  - (c) Will arrive after the stipulated commencement time of a meeting.

He or she will, as soon as is reasonably possible and prior to that meeting, lodge with the municipal manager a written application for leave of absence from the whole or any part of the meeting concerned, which application must provide reasonable and bona fide reasons for the application and show good cause for the granting of the application.

- 13.3 The municipal manager must as soon as possible inform the speaker or chairperson of the meeting concerned of any application for leave of absence received.
- 13.4 The speaker or chairperson of the meeting concerned must as soon as possible consider an application for leave of absence and either grant or reject the application with reasons and immediately inform the municipal manager of his decision.
- 13.5 The municipal manager must as soon as is reasonably possible, inform a councillor who has applied for leave of absence of the speaker or chairperson's decision.
- 13.6 A councillor will be deemed absent without leave from the meeting concerned where an application for leave of absence has not been granted and he or she
  - (a) Failed to attend a meeting; or
  - (b) Failed to remain in attendance at a meeting.
- 13.7 Where a councillor fails to remain in attendance at a meeting
  - (a) Without being granted permission to do so; or
  - (b) Without obtaining permission from the speaker or chairperson to leave prior to the close of the meeting,

The time of leaving must be recorded in the minutes of the meeting and that councillor will be deemed to have been absent without leave at that meeting.

- 13.8 Where a councillor arrives late at a meeting, without obtaining permission to do so, the time of arrival and the reasons for the late attendance must be recorded in the minutes of the meeting and the councillor may attend the meeting and sign the attendance register in terms of section 12.2.
- 13.9 Leave of absence for two or more consecutive council or committee meetings must be sanctioned by the council or the relevant committee.

#### Non-attendance

- 14.1.1 Subject to compliance with the procedure set out in section 13 and the provisions of item 4(2) of Schedule 1 of the Systems Act, a councillor who is absent without good cause from a meeting, of which notice has been given, will be liable to pay a fine equivalent to one week's remuneration, which fine may be deducted from remuneration due to the councillor concerned.
- 14.1.2 A councillor who is absent from three or more consecutive meetings of a municipal council, or from three or more consecutive meetings of a committee, which that councillor is required to attend in terms of item 3 of Schedule 1 of the Systems Act, must be removed from office as a councillor in accordance with section 14(2) (e) of the Systems Act.
- 14.1.3 Proceedings for the imposition of a fine or the removal of a councillor must be conducted in accordance with a uniform standing procedure which each municipal council must adopt.
- 14.2 Where a councillor has been absent without obtaining leave from a meeting-
  - (a) The Rules Committee as contemplated in section 43 of the Rules and Orders of Council or the speaker or chairperson as the case may be, must invite the councillor to provide a formal explanation setting out the reasons for the councillor's absenteeism from the meeting;
  - (b) The speaker or chairperson must consider the explanation and decide whether or not the councillor was absent with good cause, providing appropriate reasons for the decision;
  - (c) The councillor may appeal in writing to the speaker's or chairperson's decision within seven days of receipt of such decision.
  - (d) The council or committee, as the case may be, must
    - (i) Allow the councillor an opportunity to make representations, oral or written:
    - (ii) Consider the councillor's appeal, together with any comments from the speaker or chairperson of the meeting concerned; and
    - (iii) Make a finding as to whether the councillor was absent with or without good cause.
- 14.3 The municipal manager must keep a record of all incidents in respect of which councillors have been found to be absent or deemed to be absent without leave

- and without good cause and must submit a written report to the speaker whenever a councillor is absent from three or more consecutive meetings which that councillor was required to attend.
- 14.4 Where the speaker receives a report in terms of section 14.3, the speaker must submit the report to council and direct that the matter be investigated in accordance with Item 14 of the Code of Conduct for Councillors.

# CHAPTER 6 ADJOURNMENT

## **Adjourned meetings**

15. Subject to section 11.3, a council or committee meeting may, by majority vote, be adjourned to another day or hour but no later than 14 days after the original meeting.

# **Continuation meeting**

- 16.1 When a meeting is adjourned, notice of the continuation meeting must be served in terms of section 8 of the Rules and Orders of Council.
- 16.2 No business will be transacted at a continuation meeting except such as is specified in the notice of the meeting, which was adjourned.

# CHAPTER 7 PROCEEDINGS

## Speaker and chairpersons of meetings

- 17.1 At every meeting of the council, the speaker, or if he or she is absent, an acting speaker, will be the chairperson and will perform the duties stipulated in terms of section 37 of the Structures Act and must ensure that each councillor when taking office is given a copy of these Rules and Orders and the Code of Conduct for Councillors.
- 17.2 The speaker and chairperson of council and committee meetings –

- (a) Must maintain order during meetings;
- (b) Must ensure compliance in the council with the Code of Conduct for Councillors; and
- (c) Must ensure that meetings are conducted in accordance with these Rules and Orders.
- 17.3 If the speaker or chairperson of the council or committee of the council is absent or not available to perform the functions of speaker or chairperson, or during a vacancy, the council or committee under the direction of the municipal manager or his/her nominee must elect another councillor to act as speaker or chairperson as the case may be.
- 17.4 No meeting of the council or a committee of the council may commence or continue unless a speaker or chairperson presides at a meeting.

### **Minutes**

- 18.1 The proceedings of every council meeting must be accurately and electronically recorded and retained in accordance with the Archives and Record Service of South Africa Act, 43 of 1996.
- 18.2 Written minutes of the proceedings of each council and committee meeting must contain an accurate record of the resolutions adopted by council at such meeting.
- 18.3 The approved minutes of every meeting of a council or committee other than incommittee meetings must be available to the public.
- 18.4 Where the municipal manager is of the opinion that any resolution or proceeding of a council or committee meeting may be in contravention of any law or by-law, he or she must advise the council or committee accordingly and full details of such opinion must be recorded in the minutes.

#### Order of business

19.1 The order of business at every meeting of the council or its executive committee or committee of council, as may be applicable, is as follows:

Council	<b>Executive Committee</b>	Committee
---------	----------------------------	-----------

- Opening: Moment of reflection
- Notice of the meeting
- Granted leave of absence
- Acceptance of the agenda
- Declaration of interest
- Communication by the Speaker/Chairperson.
- Announcements
- Deputations/Presentations
- Confirmation of minutes from the previous meeting
- Outstanding matters
- Submission of reports from Council representatives from District municipality, other IGR Structures and/or related.
- Reports of the Executive Committee /Mayor, under the sections: recommendations to the council, decisions under delegated authority and decisions of the Executive Committee
- Reports from MPAC
- Report from the Audit Committee
- Reports on ward committees/ consolidated report on ward committees

- Opening: Moment of | Opening: Moment of reflection
- Notice of the meeting
- Applications for leave of absence
- Acceptance of the agenda
- Declaration of interest
   Declaration of interest
- Communication by the Speaker/Chairperson.
- Announcements
- Deputations/ Presentations
- Confirmation of minutes from previous minutes
- Outstanding matters
- Reports from Portfolio Committees
- Reports from Audit Committees
- Reports for noting
- · Reports for consideration
- In-Committee reports
- Urgent reports allowed- only with the consensus of the chairperson; and

- reflection
- Notice of the meeting
- Applications for leave of absence
- Acceptance of the agenda
- Communication by the Speaker/Chairperson.
- Announcements
- Deputation/ **Presentations**
- Confirmation of minutes from previous minutes
- Outstanding matters
- · Reports for noting
- Reports for consideration
- In-Committee reports
- Notice of Motion
- Urgent reports allowed only with the consensus of the chairperson; and

•	Report on SALGA	
	activities/other recognised	
	Bodies in Local	
	Government.	
•	Input by the Traditional	
	Leader/s	
•	Reports for noting.	
•	Reports for consideration	
•	Reports - In-Committee;	
•	Notice of Motion	
•	Questions of which Notice	
	has been given	
•	Urgent reports - allowed	
	only with the consensus of	
	the chairperson; and	
•	General matters of an	
	urgent nature.	

19.2 The speaker or chairperson may, in his discretion, at any stage bring forward any business that is on the agenda paper.

# Confirmation of minutes of previous meeting

- 20.1 The minutes of every meeting must be confirmed at the next ordinary meeting of that council or committee and must be signed by the speaker or chairperson.
- 20.2 No motion or discussion will be allowed upon the minutes of a previous meeting, other than relating to the accuracy of those minutes.

## **Deputations**

21.1 A deputation wishing to address the council or a committee of council must submit a memorandum to the municipal manager in which is set out the

- representations it wishes to make.
- 21.2 A request by a deputation to address the council or a committee of the council must be approved by the speaker or relevant chairperson.
- 21.3 The municipal manager must submit the memorandum to the council or a committee of the council, which may receive the deputation.
- 21.4 Any matter requiring consideration arising from a deputation, will not be further considered by the council or committee until the deputation has withdrawn provided that questions of clarity may be permitted.
- 21.5 A member of the public, other than a deputation, who wishes to speak at a council or committee meeting, must obtain the permission of the speaker or chairperson to do so, prior to the commencement of the meeting.
- 21.6 When speaking at a council or committee meeting, a member of the public and a deputation must comply with any directions or orders given by the speaker or chairperson.
- 21.7 If a member of the public or a deputation conducts himself/herself in a disorderly and unruly manner at any time, the speaker or chairperson must direct that that member remove himself or be removed by a Peace Officer from the precincts.
- 21.8 Any member of the public or deputation who fails or refuses to comply with the speaker's or chairperson's directions in terms of section 21.7 and section 21.8 will be guilty of an offence and liable on conviction to a fine or imprisonment for a period not exceeding one (1) month or both such fine and such imprisonment.

### Reports

- 22.1 Any report submitted to the council or a committee of the council must, with the exception of a report accepted by the speaker or chairperson as a matter of urgency, be provided to councillors in terms of section 8 of the Rules and Orders of Council.
- 22.2 The speaker or chairperson must allow debate in accordance with sections 34, 35, 36, 37, 38, 39 and 40 of the Rules and Orders of Council on any report submitted to the council or a committee of the council, at the meeting at which that report is submitted and if the debate is incomplete or does not take place for any reason whatsoever, then the debate in respect of that report must be held at

the next meeting.

#### **Motions**

- 23.1 No subject will be brought before council or a committee of council by a councillor except by way of notice of motion.
- 23.2 A notice of motion must -
  - (a) Be in writing; and
  - (b) Be signed by the councillor submitting it and by another councillor acting as seconder; and
  - (c) Refer to one matter only.
- 23.3 A notice of motion must, subject to section 7 of the Rules and Orders of Council, be lodged with the municipal manager before 12h00 seven (7) calendar days prior to the next meeting, failing which the notice will be considered at the next ensuing meeting.
- 23.4 The municipal manager must
  - (a) Date and number each notice of motion;
  - (b) Enter each notice of motion lodged in a register, which must be open to inspection by any councillor and the public; and must
  - (c) Enter each notice of motion on the agenda in the order received.
- 23.5 The speaker or chairperson must
  - (a) Read out the number of every motion and the name of the mover and seconder;
  - (b) Ascertain which motions are unopposed and these will be passed without debate; and
  - (c) Call the movers of the opposed motions in the order they appear on the agenda.
- 23.6 A councillor submitting a motion must move such motion and will have the right of reply.
- 23.7 A motion will lapse if the councillor and seconder who submitted it is not present at the meeting when such motion is being debated.
- 23.8 A councillor will be allowed not more than three (3) notices of motion on the same agenda.
- 23.9 The speaker or chairperson must not reject a motion received by him or her in

terms of these Rules and Orders.

#### Questions

- 24.1 A councillor may put a question requiring a written reply from any political or municipal office bearer of the municipality concerning any matter related to the effective performance of the municipality's functions and the exercise of its powers, provided that written notice of the question has been lodged with the speaker or chairperson and the municipal manager at least seven (7) days prior to the council or committee meeting and the municipal manager must ensure that the councilor receives a written reply from that political or municipal office bearer, at the council or committee meeting.
- 24.2 If after a question has been replied to, a councillor is of the opinion that the reply is not clear and is ambiguous, he or she may, with the consent of the speaker or chairperson, request a follow-up question.

# Supply of information to a councillor

- 25.1 No councillor may approach or communicate with any officer of the municipal administration concerning the business of the municipality other than when exercising his rights or liberties as an ordinary member of the public.
- 25.2 A councillor may approach and communicate with the municipal manager or any head of department or any officer of the municipal administration specifically designated by the municipal manager or by the head of department concerned for this purpose, in order to obtain such information as he or she may reasonably require for the proper performance of his duties as a councillor.

## General matters of an urgent nature

- 26.1 General items of an urgent nature may be placed on an agenda by the municipal manager and any member of the council with the prior consent of the speaker or chairperson, which consent will not be unreasonably withheld.
- 26.2 Prior to adoption, councillors must be afforded reasonable time to peruse and consider any report or official documents submitted to the council.

## Interpretation

27. If a majority of councillors present so resolve, an interpreter may be used in meetings of the council and committees of the council.

#### In-committee

- 28.1.1 Subject to section 5 of the Rules and Orders of Council, the council or a committee of council may, at any time, resolve to proceed in-committee.
- 28.1.2 The public will be excluded from any in-committee meetings.
- 28.1.3 The municipal manager or another official exempted from this section by the speaker or chairperson, will not be excluded from any in-committee meeting.
- 28.1.4 All proceedings in-committee must be recorded in terms of section 18.1 and 18.2 and must be confidential.
- 28.1.5 Unauthorized disclosure of any confidential matter must be dealt with in terms of the Code of Conduct of Councillors and Code of Conduct for municipal staff members.
- 28.2 The Council will be in Committee when discussing any of the following matters:
  - (a) A trade secret or confidential commercial information of any supplier of the municipality or any person rendering a service to the municipality;
  - (b) Personal and private information of any councillor or an employee of the municipality;
  - (c) The intention of the municipality to purchase or acquire land or buildings;
  - (d) The price a municipality may offer for the purchase or acquisition of land or buildings;
  - (e) Any report addressing legal proceedings that the municipality is involved in or contemplating instituting or defending;
  - (f) Disciplinary proceedings or proposed disciplinary proceedings again against any employee;
  - (g) Any matter that might not be disclosed in terms of legislation;
  - (h) Consideration of the minutes of previous In Committee discussions.

28.3 A councillor may, when an item in the agenda is put to order, other than a matter referred to in 28.2 above, and provided it is not a matter that is required in law to be dealt with in open council, propose with motivation, that the matter be further dealt with In Committee. The ruling of the Speaker in this regard will be final and no further discussion will be allowed.

# CHAPTER 8 VOTING

## **Decisions by voting**

- 29.1 A quorum must be present in order for a vote to be taken.
- 29.2 All questions concerning the following matters must be determined by a decision taken by the council with a supporting vote of a majority of the number of councillors determined in accordance with the municipality's establishment notice
  - (a) The passing of by-laws;
  - (b) The approval of IDP and budgets;
  - (c) The imposition of rates and other taxes, levies and duties;
  - (d) The raising of loans;
  - (e) The rescission of a council resolution within 6 months of the taking thereof; and
  - (f) Any other matter prescribed by legislation.
- 29.3 All other questions before the council must be decided by a majority of the votes cast by the councillors present.
- 29.4 If on any matter there is an equality of votes, the speaker or chairperson may exercise a casting vote in addition to a deliberative vote as a councillor, provided that a speaker or chairperson will not exercise a casting vote during the election of any office bearer of council and when Council considers matters listed in section 162 of the Constitution.

### Method of voting

30.1 Voting will be by a show of hands unless the law prescribes otherwise, or the

- council or committee by resolution of a majority of the councillors present resolves to proceed with a secret written ballot.
- 30.2 During the taking of a vote no councillor may leave the council chamber or committee room.
- 303 The municipal manager or his nominee, will count the votes cast and will record the result of voting, but the speaker or chairperson will announce the result.

## **Dissenting votes and Abstention**

- 31.1 A councillor may request that his dissenting vote be recorded as evidence of how he or she voted on the motion.
- 31.2 A member may abstain from voting without leaving the chamber.

#### **CHAPTER 9**

### REVOCATION OF COUNCIL AND COMMITTEE RESOLUTIONS

#### **Revocation of Council Resolutions**

- 32.1 Approval to revoke or alter a resolution of council may not be delegated to any person or committee.
- 32.2 Prior notice of an intention to move a motion for the revocation or alteration of a council resolution must be given.
- 32.3 Any revocation or alteration of a council resolution must be made within a period of six months as provided for in section 29(2)(e).

## **Revocation of Committee Resolutions**

- 33.1 Approval to revoke or alter a resolution of a committee of the council may not be delegated to any person.
- 33.2 Prior notice of an intention to move a motion for the revocation or alteration of a resolution of a committee of the council must be given.
- 33.3 Any revocation or alteration of a resolution of a committee of the council must be approved by a majority of the number of the members of that committee.

# CHAPTER 10 DEBATE

## Opportunity to speak

- 34.1 A councillor may only speak when so directed by the speaker or chairperson.
- 34.2 A councillor may indicate a desire to speak by raising his hand and awaiting the direction of the speaker or chairperson, which direction must not be withheld.
- 34.3 Councillors and officials must direct their address to the speaker or chairperson.

#### Relevance

35. Every speaker must restrict him or herself strictly to the matter under consideration.

## Length of speeches

36. Other than the delivery of the mayoral report or the presentation of the estimates of income and expenditure, no speech will exceed five (5) minutes in length without the consent of the speaker or chairperson.

## Councillors to speak only once

37. A councillor may not speak more than once on any motion or proposal provided that the mover of the motion may speak to the motion, will have the right of reply and the reply will be confined to answering previous speakers and will not introduce any new matter into the debate.

## Precedence of the speaker or chairperson

**38.** Whenever the speaker or chairperson rises during a debate, any councillor then speaking or offering to speak must seat himself and the councillor must be silent, so that the speaker or chairperson may be heard without interruption.

#### Points of order

- 39.1 Any councillor may raise a point of order at any time by standing to draw the attention of the speaker or chairperson.
- 39.2 Any member will only be allowed to raise one point of order and one point of personal explanation during the council meeting. Only one point of order on the same matter will be allowed.
- 39.3 The ruling of the speaker or chairperson on a point of order will be final and will not be open to discussion.

## **Explanation**

40. Any councillor may speak in explanation, provided that such explanation is confined to some material part of the discussion, which may have been misunderstood.

# CHAPTER 11 CONDUCT

## **General conduct**

- 41.1 The Speaker or the chairperson of the meeting in the event of a meeting other than a council meeting shall:
  - a) Maintain order during meetings
  - b) Ensure compliance with the Code of Conduct for Councillors during meetings
  - c) Ensure that meetings are conducted in accordance with the Council's Rules and Orders
  - d) Ensure that members conduct themselves in a dignified and orderly manner during meetings are dressed appropriately for the dignity of the meeting and ensure that no political party attire or regalia is acceptable within the Council Chamber
  - e) Ensure that members of the public attending meetings are seated in areas designated for that purpose

- f) Ensure that members of the public attending meetings conduct themselves in an orderly manner and obey any ruling made by the Speaker or chairperson of the meeting
- g) Ensure that any councillor or member of the public refusing to comply with the ruling of the Speaker or chairperson leaves the meeting
- h) Ensure that Council conduct its business in the highest decorum and integrity that the occasion deserves;
- i) Ensure adherence to the code of conduct (j) Ensure adherence to the rule of law and the by-laws of the municipality;
- j) Ensure that all members do not use offensive or objectionable language; and
- k) Ensure that members do not use a cellular phone during, bring a firearm or any dangerous weapon into, a meeting of council or any of its committees.

# Misconduct and Disorderly Conduct of a Councillor or persons other than Councillors

- 42.1 The speaker may order a councillor to withdraw and apologies for any word, statement, opinion or gesture made by that councillor.
- 42.2 If a councillor or councillors behave improperly during a meeting of council or any of its committees, the speaker must direct the councillor or councillors to conduct himself or themselves properly and, if speaking, to stop speaking and resume his seat or seats.
- 42.3 In the event of persistent disregard of the directions of the speaker, the speaker must direct such councillor or councillors to retire from the meeting and remove himself or themselves from the place of meeting until the item under discussion has been finalized.
- 42.4 In the event that any misconduct by a councillor or councillors prejudices the proceedings of the council or committee the speaker or chairperson must adjourn the meeting and any such misconduct by a councillor or councillors must be dealt with in terms of these Rules and Orders and the Code of Conduct.
- 42.5 Where a councillor refuses to retire from a meeting or in the event of more than one councillor having to be ejected from the meeting, and such councillor/s refuse/s to leave the meeting, the Speaker shall request an authorised official to

facilitate the removal of such councillor/s from the chamber. If this cannot be done orderly, the chairperson of a meeting may adjourn proceedings for a period not exceeding 15 minutes, in order for the relevant councillors to retire or to be ejected from the venue of the meeting. If, at the resumption of proceedings, the councillor/s have not left / been ejected, the meeting may be adjourned for another 10 minutes to address the situation. The chairperson may rule that after the second adjournment the meeting will re-convene at another venue and any councillor/s ordered to retire or so evicted or ordered to be evicted will be refused entry to the alternative venue. The authorised official of the council will ensure that such councillor/s do/es not enter such an alternative venue.

42.6 Any person, other than a councillor, who misconducts himself or herself, behaves in an unseemly manner or interrupts the proceedings of the council or any committee at any meeting shall, if the Speaker or chairperson so directs, be removed from the chamber or the venue where the meeting is being held. If the person refuses to leave, the authorised official will be responsible to remove such person from the meeting. The chairperson may exclude such person from further admittance to the council chamber or the meeting venue for such period as it may be deemed fit

# CHAPTER 12 COMMITTEES

### **Rules Committee**

- 43.1 The municipal council may by resolution of a majority of councillors establish a special committee to be known as the Rules Committee to investigate and make findings on any alleged breaches of the Code of Conduct of Councillors, including sanctions for non-attendance at meetings and to make recommendations regarding any other matter concerning these Rules and Orders.
- 43.2 The Rules Committee will consist of the speaker, the mayor and one representative of each political party represented on the council, such representative to be nominated from time to time by each political party.

#### Own rules

44.1 These Rules and Orders are applicable to all Committees of the Council. No Committee of the Council may determine its own rules.

## The chairperson

- 45.1 The chairperson of a committee must-
  - (a) Preside at every meeting of the committee at which he or she is present; and
  - (b) Be entitled to vote in the first instance and in the case of an equality of votes in addition to his deliberative vote, will give a second or casting vote.
- 45.2 In his absence, the acting or deputy chairperson will have the same powers and rights of voting as those possessed by the chairperson.

# CHAPTER 13 PECUNIARY INTEREST

## **Declaration of pecuniary interest**

- 46.1 A councillor or official must disclose to the municipal council, or to any committee of which that councillor is a member or part of the meeting, any direct or indirect personal or private business interest that that councillor, or any spouse, partner or business associate of that councillor may have in any matter before the council or committee.
- 46.2 The councillor or official making a declaration must withdraw from the proceedings of the council or committee unless the council or committee decides that the councillor's or officials direct or indirect interest in that matter is trivial or irrelevant.
- 46.3 A councillor or official who, or whose spouse, partner, business associate or close family member, acquired or stands to acquire any direct benefit from a contract concluded with the municipality, must disclose full particulars of the benefit of which the councillor is aware at the first meeting of the council at which it is possible for the councillor to make disclosure.
- 46.4 The disclosure of interests in terms of section 46.1 and benefit in terms of section

- 46.3 does not apply to an interest or benefit which a councillor or official, or a spouse, partner, business associate or close family member, has or acquires in common with other residents of the municipality.
- 46.5 When elected or appointed, a councillor or official must within 60 days or as soon as possible thereafter declare in writing to the municipal manager the financial interests referred to in item 7 of schedule 1 of the Systems Act.

# CHAPTER 14 BREACH AND SANCTIONS

### **Breach**

47. Any councillor who fails or refuses to obey these Rules and Orders of Council, or any resolution of Council, may be guilty of a breach of the Code of Conduct for Councillors and the Code of Conduct for Members.

#### Sanction

48. Where it is alleged that a councillor or official has breached these Rules and Orders, the council must, in terms of Item 13 & 14 of the Code of Conduct and disciplinary procedures, authorise an investigation into the alleged breach and may impose a sanction in keeping with Schedule 1 of the Local Government: Municipal Systems Act, 2002 or the Uniform Standing procedure.

## **CHAPTER 15**

# STANDING RULES AND ORDERS OF VIRTUAL MEETINGS OF UMUZIWABANTU LOCAL MUNICIPAL COUNCIL AND ITS COMMITTEES

Be it enacted by the Council of the Umuziwabantu Local Municipality, in terms of section 156(2) of the Constitution of the Republic of South Africa, 1996, read with section 11(3)(m) of the Local Government: Municipal Systems Act, 2000 (Act No. 32 of 2000), as follows:

## A. ARRANGEMENT OF RULES

- 1. Object
- 2. Notice of Council and Committee meetings
- 3. Service of notices and agenda
- 4. Non-receipt of notice
- 5. Technical Support
- 6. Admission of public
- 7. Quorum
- 8. Decisions by voting
- 9. Dissenting votes and Abstention
- 10. Minutes and Records
- 11. Attendance
- 12. Adjourned meeting
- 13. Continuation meeting
- 14. General Conduct
- 15. Misconduct and Disorderly Conduct of a Councillor or persons other than Councillor
- 16. Breach
- 17. Sanction.

## **Object**

1. The purpose of these Rules is to enable the Municipal Council and its Committees to hold virtual meetings and sittings using technological platforms in terms of applicable legislation, as the current Rules do not make provision for virtual council or committee meetings, voting mechanism applicable to such matters, provision for public access to such meetings and other ancillary matters.

## **Notice of Council or Committee meetings**

- **2.** (1) The council must hold an ordinary meeting of the council not less than once in every three months, subject to applicable legislation.
  - (2) The Chairperson of Council or a Committee of Council must convene all virtual meetings of the council or committee in accordance with the procedure prescribed in the Rules and Orders of the Council adopted on 08 November 2018, subject to the following rules:
    - (a) It shall be the responsibility of the Chairperson of the virtual meeting to issue a duly signed notice, containing the agenda of the proposed virtual meeting and its annexures;
    - (b) The particulars of the virtual meeting must include the date, time and form (teleconference or videoconferencing) of meeting;
    - (c) All documents of the virtual meeting shall be distributed by any form of electronic communication to which members have access;
    - (d) The Notice to attend a **virtual meeting** must be given at least
      - (i) five (5) calendar days prior to an ordinary virtual meeting; and
      - (ii) two (2) calendar days prior to a special virtual meeting.
    - (e) The speaker may call a special virtual meeting of the council for the purpose of pertinent or urgent council business or at the request of a majority of the councillors of the municipality.
    - (f) A special virtual meeting must be held no later than four days from the date of receipt of a request.
    - (g) A request for the calling of a special virtual meeting, must comply with the requirements prescribed in Rules and Orders adopted by the Council on 08 November 2018.

# Service of notices and agenda

- **3.**(1) The Notice to attend a virtual meeting or any other official communication from the council, must be delivered to
  - (a) an e-mail address;
  - (b) by a short message service; or
  - (c) by a WhatsApp message;

Provided that contact details **must** be submitted by each councillor to the municipal manager, in writing, by electronic means, within two days of adoption of these Rules, where such details have changed.

(2) Subject to in-committee meetings, notices of virtual meetings must be displayed on the municipal website, including details of a continuation meeting.

## Non-receipt of notice

- **4.** (1) A councillor may request an investigation regarding the non-receipt of a notice to attend a virtual meeting.
  - (2) The findings of the investigation must be tabled at the next council meeting.
  - (3) Non-receipt of a notice to attend a virtual meeting will not affect the validity of any meeting or proceedings of council or any of its committees.

## **Technical Support**

- 5. (1) The Municipal Manager is responsible for providing technical support to the Municipal Council and each Committee of Council.
  - (2) The Municipal Manager must for this purpose designate Technical Support Teams comprising of at least one secretarial official and one ICT Official for the Municipal Council and each Committee.
  - (3) The Technical Support Teams must perform pre-conference testing at least a day before each meeting.
  - (4) The Technical Support Team must be available at all times during the meetings.
  - (5) During meetings the system should be treated as "live" even when there are no images appearing on the screen(s).
  - (6) The Municipal Manager must ensure that the system has the capacity to and is

able to record all meetings.

## Admission of the public

- **6.** (1)The Council and Committees of Council must facilitate public involvement on matters before it by electronic means.
  - (2) The council or a committee of the council, may not for any reason whatsoever, exclude the public when considering, voting or noting any of the following matters
    - (a) a draft by-law tabled in the council;
    - (b) a budget tabled in the council;
    - (c) the municipality's integrated development plan, or any amendment of the plan, or any amendment of the plan tabled in council;
    - (d) the municipality's performance management system, or any amendment of the system, tabled in council;
    - (e) the decision to enter into a service delivery agreement;
    - (f) any reports on an award in terms of supply chain management policy;
    - (g) the disposal or acquisition of municipal capital asset; and
    - (h) any other matter prescribed by legislation.
  - (3) Members of the public are entitled to request a link to join the proceedings of open virtual council and committee meetings.
  - (4) Virtual meetings may also be publicized through live streaming on social media, community radio or via video capable screens mounted outside the council chamber or any other place accessible to the public provided such places allow members of the public to observe social distance, with no more than five people watching the proceedings at any given time.
  - (5) Where the municipal council or committee deems it necessary to hold incommittee proceedings, the Chairperson shall declare the meeting closed to the public and command the Technical Support Team to switch off public access to the proceedings, subject to applicable legislation.

## Quorum

7. (1)(a) Notwithstanding that there may be vacancies, the quorum of a council must be fifty percent plus one of the total number of councillors determined in accordance with

the municipality's establishment notice, before a vote may be taken on any matter.

(b) Subject to a quorum, the failure of any councillor to vote will not invalidate the proceedings of the council meeting.

## **Decisions by voting**

- 8. (1) A quorum must be present in order for a vote to be taken.
  - (2) All questions concerning the following matters must be determined by a decision taken by the council with a supporting vote of a majority of the number of councillors determined in accordance with the municipality's establishment notice
    - (a) the passing of by-laws;
    - (b) the approval of budgets;
    - (c) the imposition of rates and other taxes, levies and duties;
    - (d) the raising of loans;
    - (e) the rescission of a council resolution within 6 months of the taking thereof; and
    - (f) any other matter prescribed by legislation.
  - (3) All other questions before the council must be decided by a majority of the votes cast by the councillors present either electronically or by voice.
  - (4) If on any matter there is an equality of votes, the speaker or chairperson may exercise a casting vote in addition to a deliberative vote as a councillor, provided that a speaker or chairperson will not exercise a casting vote during the election of any office bearer of council and when Council considers matters listed in section 160(2) of the Constitution, namely:
    - (a) the passing of by-laws;
    - (b) the approval of budgets;
    - (c) the imposition of rates and other taxes, levies and duties;
    - (d) the raising of loans; and
    - (f) any other matter prescribed by legislation.
  - (5) For the purposes of voting, the Municipal Manager must maintain a system that is capable of verifying the votes of delegates cast either electronically or by voice.
  - (6) Traditional Leaders participating in Council shall be afforded with an opportunity to address the Council on a matter before a vote is undertaken.

- (7) Voting shall be in accordance with this Rule unless if the law prescribes otherwise, or the council or committee by resolution of a majority of the councillors present, resolve to proceed with a secret vote.
- (8) Where a vote is undertaken in secret, each Councillor must be contacted directly by the municipal manager or his nominee, and each vote must be recorded in writing for record purposes, provided that the breach of confidentiality shall result in disciplinary processes.
- (9) During the taking of a vote, no councillor may leave the electronic platform used for the virtual meeting.
- (10) The municipal manager or his nominee must confirm the votes cast and record the result, but the speaker or chairperson will announce the result.
- (11) A councillor shall be entitled to verify with the municipal manager, his/her secret vote cast.

## **Dissenting votes and Abstention**

- **9.** (1) A councillor may request that his dissenting vote be recorded as evidence of how he or she voted on the motion.
  - (2) A member may abstain from voting without leaving the virtual meeting.

### **Minutes and Records**

- 10.(1) The proceedings of every council meeting must be accurately and electronically recorded and retained in accordance with the Archives and Record Service of South Africa Act, 43 of 1996.
  - (2) The correctness of the minutes of the Council or Committee meeting must be considered at the next meeting, failing which, at the following meeting.
  - (3) The approved minutes of every meeting of a council or committee other than incommittee meetings must be available to the public on request within a reasonable period following the meeting.
  - (4) Where the municipal manager is of the opinion that any resolution or proceeding of a council or committee meeting may be in contravention of any law or by-law, he or she must advise the council or committee accordingly and full details of such opinion must be recorded in the minutes.

#### **Attendance**

- **11.** (1) All councillors must punctually attend and remain in attendance at each virtual meeting of the council or committee of which that councillor is a member except when
  - (a) leave of absence is granted in terms of the adopted Rules and Orders adopted by the Council on 08 November 2018; and
  - (b)that councillor is required to withdraw in terms of Rules and Orders adopted by the Council on 18 November 2018.
  - (2) Applications for leave of absence must be submitted to the chairperson and the secretariat by electronic means at the disposal of each member in line with the timeframes specified in the adopted Rules and Orders adopted by the Council.
  - (3) The Speaker must confirm attendance of councillors at the beginning of the virtual meeting and prior to each adjournment.
  - (4) Attendance must be recorded and filed in the office of the municipal manager.
  - (5) Any councillor who is entitled to leave of absence in terms of the Rules and no longer requires such leave, is entitled to attend, participate and vote in the virtual meeting from which leave of absence was granted.
  - (6) Leave of absence must be processed in terms of the process outlined in the Rules and Orders adopted by the Council.
  - (7) A councillor will be deemed absent without leave from the virtual meeting concerned where an application for leave of absence is made at the meeting or has not been granted and he or she
    - (a) failed to attend a virtual meeting;
    - (b) failed to remain in attendance at a virtual meeting; or
    - (c) arrives late at the virtual meeting.
  - (8) Application for leave of absence for two or more consecutive virtual council or committee meetings must be sanctioned by the council.
  - (9) Non-attendance must be must be processed in terms of the process outlined in the Rules and Orders adopted by Council.

# **Adjourned meetings**

**12.** A virtual council or committee meeting may, by majority vote, be adjourned, based on good cause, to another day or hour but no later than 14 days after the original meeting.

# **Continuation meetings**

- **13.**(1) When a virtual meeting is adjourned, the notice of the continuation meeting must be served in terms of these Rules.
  - (2) No other business will be transacted at a continuation meeting except such as is specified in the notice of the meeting, which was adjourned.

## **General conduct**

- **14.** (1) The Speaker or chairperson of a committee must:
  - I) maintain order during meetings;
  - m) ensure compliance with the Code of Conduct for Councillors during meetings;
  - n) ensure that meetings are conducted in accordance with the Council's Rules and Orders;
  - ensure that members conduct themselves in a dignified and orderly manner during meetings and are dressed for the dignity of the meeting when attending video conference meetings
  - ensure that no person wears political party attire or regalia during video conference council or committee meetings;
  - q) ensure that members of the public attending meetings conduct themselves in an orderly manner and obey any ruling made by the Speaker or chairperson of the meeting;
  - r) direct that any councillor or member of the public refusing to comply with the ruling of the Speaker or chairperson leaves the meeting;
  - s) ensure that Council conduct its business in the highest decorum and integrity that the occasion deserves; and
  - t) ensure that all members do not use offensive or objectionable language.

# Misconduct and Disorderly Conduct of a Councillor or persons other than Councillors

- **15. (1)** The speaker may order a councillor to withdraw and apologise for any word, statement, opinion or gesture made by that councillor.
  - (2) If a councillor or councillors behaves improperly during a virtual meeting of council

- or any of its committees, the speaker must direct the councillor or councillors to conduct himself or themselves properly and, if speaking, to stop speaking.
- (3) In the event of persistent disregard of the directions of the speaker, the speaker must direct such councillor or councillors to retire from the meeting and to remove himself until the item under discussion has been finalised.
- (4) Where a councillor refuses to retire from a meeting, the Speaker may direct that the councillor be removed from the virtual platform of the meeting.
- (5) Any person, other than a councillor, who misconducts himself or herself, behaves unseemly, must, if the Speaker or chairperson so directs, be removed from the virtual platform of the meeting.

## Breach

**16.** Any councillor who fails or refuses to obey these Rules and Orders, or any resolution of Council, may be guilty of a breach of the Rules and the Code of Conduct – as per Chapter 14 of the Rules of Order.

#### Sanction

17. (1) Where it is alleged that a councillor has breached these Rules and Orders, the council must, in terms of Item 13 and 14 of the Code of Conduct, authorise an investigation into the alleged breach and may impose a sanction in keeping with Schedule 1 of the Local Government: Municipal Systems Act, 2002 - as per Chapter 14 of the Rules of Order.

# CHARPTER 16 GENERAL PROVISIONS

## Suspension of a rule or order

49.1 In instances of urgency or where a council considers that adherence to a section would be unreasonable and would prejudice the operation of a meeting of the council, then the council may with the approval of the majority of the number of

.

councillors of the municipality and for the duration of that meeting, temporarily relax the provisions of a section, provided that:

- (a) Such relaxation must not be in contravention of any national or provincial legislation or any by-law of the municipality;
- (b) No Rule may be relaxed when the removal of any political office bearer is before the council.
- (c) The suspension or relaxation of the section relates to an item on the agenda for the meeting of the council or committee of the council; and
- (d) Section 23 of the Rules and Orders of Council must not be suspended; and
- (e) The reasons for the suspension of the section are recorded in the minutes of the meeting.

## Adoption as by-law

50. These Rules and Orders must be adopted as a by-law of the Umuziwabantu Local Municipality.

## Repeal of existing Rules and Orders

51. The council's existing Rules and Orders are hereby repealed.

### Short title and commencement

52. These Rules and Orders shall be called Umuziwabantu Local Municipal Standing Rules and Orders (for both Contact/physical and Virtual Meetings of the Umuziwabantu Local Municipal Council and its Committees and shall become operational upon adoption by the Council.

#### **SCHEDULE 1**

#### CODE OF CONDUCT FOR COUNCILLORS

[Schedule 1 amended by ss. 45 and 46 of Act 51 of 2002 and ss. 20 and 21 of Act. 19 of 2008]

### **Preamble**

Councillors are elected to represent local communities on municipal councils, to ensure that municipalities have structured mechanisms of accountability to local communities, and to meet the priority needs of communities by providing services equitably, effectively and sustainably within the means of the municipality. In fulfilling this role councillors must be accountable to local communities and report back at least quarterly to constituencies on council matters, including the performance of the municipality in terms of established indicators. In order to ensure that councillors fulfill their obligations to their communities, and support the achievement by the municipality of its objectives set out in section 19 of the Municipal Structure Act, the following Code of Conduct is established.

## 1. Definitions

In this Schedule 'partner' means a person who permanently lives with another person in a manner as if married.

## 2. General conduct of councillors

A councillor must-

- (a) Perform the functions of office in good faith, honesty and a transparent manner; and
- (b) At all times act in the best interest of the municipality and in such a way that the credibility and integrity of the municipality are not compromised.

## A2. Voting at meetings

A councillor may not vote in favour of or agree to a resolution which is before the council or a committee of the council which conflicts with any legislation applicable to local government.

## 3. Attendance at meetings

A councillor must attend each meeting of the municipal council and of a committee of which that councillor is a member, except when-

- (a) Leave of absence is granted in terms of an applicable law or as determined by the rule and orders of the council; or
- (b) That councillor is required in terms of this Code to withdraw from the meeting.

## 4. Sanction for non-attendance of meetings

- (1) A municipal council may impose a fine as determined by the standing rules and orders of the municipal council on a councillor for;
  - (a) Not attending a meeting which that councillor is required to attend in terms of item 3; or
  - (b) Failing to remain in attendance at such a meeting.
- (2) A councillor who is absent from three or more consecutive meetings of a municipal council, or from three or more consecutive meetings of a committee, which that councillor is required to attend in terms of item 3, must be removed from office as a councillor.
- (3) Proceedings for the imposition of a fine or the removal of a councillor must be conducted in accordance with a uniform standing procedure which each municipal council must adopt for the purposes of this item. The uniform standing procedure must comply with the rules of natural justice.

#### 5. Disclosure of interests

(1) A councillor must-

- (a) disclose to the municipal council, or to any committee of which that councillor is a member, any direct or indirect personal or private business interest that that councillor, or any spouse, partner or business associate of that councillor may have in any matter before the council or the committee; and
- (b) Withdraw from the proceedings of the council or committee when that matter is considered by the council or committee, unless the council or committee decides that the councillor's direct or indirect interest in the matter is trivial or irrelevant.
- (2) A councillor who, or whose spouse, partner, business associate or close family member, acquired or stands to acquire any direct benefit from a contract concluded with the municipality, must disclose full particulars of the benefit of which the councillor is aware at the first meeting of the municipal council at which it is possible for the councillor to make the disclosure.
- (3) This section does not apply to an interest or benefit which a councillor, or a spouse, partner, business associate or close family member, has or acquires in common with other residents of the municipality.

## 6. Personal gain

- (1) A councillor may not use the position or privileges of a councillor, or confidential information obtained as a councillor, for private gain or to improperly benefit another person.
- (2) No councillor may be a party to or beneficiary under a contract for the provision of goods or services to any municipality or any municipal entity established by a municipality.

#### 7. Declaration of interests

- (1) When elected or appointed, a councillor must within 60 days declare in writing to the municipal manager the following financial interests held by that councillor:
  - (a) Shares and securities in any company;
  - (b) Membership of any close corporation;

- (c) Interest in any trust;
- (d) Directorships;
- (e) Partnerships;
- (f) Other financial interests in any business undertaking;
- (g) Employment and remuneration;
- (h) Interest in property;
- (i) Pension; and
- (j) Subsidies, grants and sponsorships by any organization.
- (2) Any change in the nature or detail of the financial interests of a councillor must be declared in writing to the municipal manager annually.
- (3) Gifts received by a councillor above a prescribed amount must also be declared in accordance with sub item (1).
- (4) The municipal council must determine which of the financial interests referred in sub item (1) must be made public having regard to the need for confidentiality and the public interest for disclosure.

#### 8. Full-time councillors

A councillor who is a full-time councillor may not undertake any other paid work except with the consent of a municipal council which consent shall not unreasonably be withheld.

## 9. Rewards, gifts and favours

A councillor may not request, solicit or accept any reward, gift or favour for-

- (a) Voting or not voting in a particular manner on any matter before the municipal council or before a committee of which that councillor is a member;
- (b) Persuading the council or any committee in regard to the exercise of any power, function or duty;
- (c) Making a representation to the council or any committee of the council;

(d) Disclosing privileged or confidential information.

or

### 10. Unauthorized disclosure of information

- (1) A councillor may not without the permission of the municipal council or a committee discloses any privileged or confidential information of the council or committee to any unauthorized person.
- (2) For the purpose of this item 'privileged or confidential information' includes any information-
- (a) Determined by the municipal council or committee to be privileged or confidential:
  - (b) Discussed in closed session by the council or committee;
  - (c) disclosure of which would violate a person's right to privacy; or
  - (d) declared to be privileged, confidential or secret in terms of law.
- (3) This item does not derogate from the right of any person to access to information in terms of national legislation.

### 11. Intervention in administration

A councillor may not, except as provided by law-

- interfere in the management or administration of any department of the municipal council unless mandated by council;
- (b) give or purport to give any instruction to any employee of the council except when authorized to do so;
- (c) obstruct or attempt to obstruct the implementation of any decision of the council or a committee by an employee of the council; or
- (d) encourage or participate in any conduct which would cause or contribute to maladministration in the council.

## 12. Council property

A councillor may not use, take, acquire or benefit from any property or asset owned, controlled or managed by the municipality to which that councillor has no right.

## 12A Councillor in arrears

A councillor may not be in arrears to the municipality for rates and service charges for a period longer than 3 months.

## 13. Duty of chairpersons of municipal councils

- (1) If the chairperson of a municipal council, on reasonable suspicion, is of the opinion that a provision of this Code has been breached, the chairperson must –
- (a) authorize an investigation of the facts and circumstances of the alleged breach;
  - (b) give the councillor a reasonable opportunity to reply in writing regarding the alleged breach; and
  - (c) report the matter to a meeting of the municipal council after paragraphs (a) and (b) have been complied with.
- (2) A report in terms of sub item (1) (c) is open to the public.
- (3) The chairperson must report the outcome of the investigation to the MEC for local government in the province concerned.
- (4) The chairperson must ensure that each councillor when taking office is given a copy of this Code and that a copy of the Code is available in every room or place where the council meets.

## 14. Breaches of Code

- (1) A municipal council may-
  - (a) investigate and make an finding on any alleged breach of a provision of this Code; or
  - (b) establish a special committee-
    - (i) to investigate and make a finding on any alleged breach of this Code: and
    - (ii) to make appropriate recommendations to the council.
- (2) If the council or a special committee finds that a councillor has breached a provision of this Code, the council may-
  - (a) issue a formal warning to the councillor;
  - (b) reprimand the councillor;

- (c) request the MEC for local government in the province to suspend the councillor for a period;
- (d) fine the councillor; and
- (e) request the MEC to remove the councillor from office.
- (3) Any councillor who has been warned, reprimanded or fined in terms of paragraph (a), (b) or (d) of sub item (2) may within 14 days of having been notified of the decision of council
  - (a) Appeal to the MEC for local government in writing setting out the reasons on which the appeal is based.
  - (b) A copy if the appeal must be provided to the council.
  - (c) The council may within 14 days of receipt of the appeal referred to in paragraph (b) make any representation pertaining to the appeal to the MEC for local government in writing setting out the reasons on which the appeal is based.
  - (d) The MEC for local government may, after having considered the appeal, confirm, set aside or vary the decision of the council and inform the councillor and the council of the outcome of the appeal.
- (4) The MEC for local government may appoint a person or a committee to investigate any alleged breach of a provision of this Code and to make a recommendation as to the appropriate action in terms of sub item (2) if a municipal council does not conduct an investigation contemplated in sub item (1) and the MEC for local government considers it necessary.
- (5) The Commissions Act, 1947 (Act 8 of 1947), or where appropriate, applicable provincial legislation, may be applied to an investigation in terms of sub item (4).
- (6) If the MEC is of the opinion that the councillor has breached a provision of this Code, and that such contravention warrants a suspension or removal from office, the MEC may-
  - (a) suspend the councillor for a period and on conditions determined by the MEC; or
  - (b) remove the councillor from office.
- (7) Any investigation in terms of this item must be in accordance with the rules of natural justice.

## 15. Application of Code to traditional leaders.

- (1) items 1, 2, 5, 6, 9 (b) to (d), 10, 11, 12, 13 and 14 (1) apply to a traditional leader who participates or has participated in the proceedings of a municipal council in terms of section 81 of the Municipal Structures Act.
- (2) These items must be applied to the traditional leader in the same way they apply to councillors.
- (3) If a municipal council or a special committee in terms of item 14 (1) finds that a traditional leader has breached a provision of this Code, the may-
  - (a) issue a formal warning to the traditional leader; or
  - (b) request the MEC for local government in the province to suspend or cancel the traditional leader's right to participate in the proceedings of the council.
- (4) The MEC for local government may appoint a person or a committee to investigate any alleged breach of a provision of this Code and to make a recommendation on whether the right of the traditional leader to participate in the proceedings of the municipal council should be suspended or cancelled.
- (5) The Commissions Act, 1947, may be applied to an investigation in terms of sub item (4).
- (6) If the MEC is of the opinion that the traditional leader has breached a provision of this Code, and that such breach warrants a suspension or cancellation of the traditional leader's right to participate in the council's proceedings, the MEC may –
- (a) suspend that right for a period and on conditions determined by the MEC, or
  - (b) cancel that right.
- (7) Any investigation in terms of this item must be in accordance with the rules of natural justice.
- (8) The suspension or cancellation of a traditional leader's right to participate in the proceedings of a council does not affect that traditional leader's right to address the council in terms of section 81 (3) of the Municipal Structures Act.

#### **SCHEDULE 2**

#### **DEFINITIONS**

Unless the context indicates otherwise:-

"administrative decision" means a decision that:-

- (a) Implements policy or legislation;
- (b) Has a legal effect; and
- (c) Constitutes a legally binding determination of rights.

"Code of Conduct" means the Code of Conduct for Councillors contained in Schedule 1 of the Act;

"MEC" means the KwaZulu Natal Member of the Executive Council for local Government and any successor-in-title to the position; and

"the Act" means the Local Government: Municipal Systems Act, 2000 (act No. 32 of 2000) as amended.

#### 1. LEGISLATIVE PROVISION

#### PREAMBLE TO SCHEDULE 1 OF THE CODE OF CONDUCT

The Preamble to the Code of Conduct provides as follows:

"Councillors are elected to represent local communities on Municipal Councils, to ensure that Municipalities have structured mechanisms of accountability to local communities, and to meet the priority needs of communities by providing services equitably, effectively and sustainably within the means of the municipality. In fulfilling this role Councillors must be accountable to local communities and report back at least quarterly to constituencies on Council matters, including the performance of the municipality in terms of established indicators. In order to ensure that Councillors fulfill their obligations to their communities, and support the achievement by the municipality of its objectives set out in section 19 of the Municipal Structures Act, the following Code of Conduct is established."

#### 2. ITEM 13 OF THE CODE OF CONDUCT

Item 13 of the Code of Conduct provides as follows:

**Duty of Chairpersons of Municipal Councils** 

- (1) If the Chairperson of a Municipal Council, on reasonable suspicion, is of the opinion that a provision of this Code has been breached, the Chairperson much;
  - a. Authorize an investigation of the facts and circumstances of the alleged breach;
  - b. Give the Councillor a reasonable opportunity to reply in writing regarding the alleged breach; and
  - c. Report the matter to a meeting of the Municipal Council after paragraphs a. and b. have been complied with
- (2) A report in terms of sub-item (1)(c) is open to the public;
- (3) The Chairperson must report the outcome of the investigation to the MEC for local government in the province concerned;
- (4) The Chairperson must ensure that each Councillor when taking office is given a copy of this Code and that a copy of the Code is available in every room or place where the Council meets.

#### 3. ITEM 14 OF THE CODE OF CONDUCT

Item 14 of the Code of Conduct provides as follows "Breaches of Code"

- (1) A municipal council may:-
  - a. Investigate and make a finding on any alleged breach of a provision of the Code; or
  - b. Establish a Special Committee:-
    - To investigate and make a finding on any alleged breach of this Code; and
    - ii. To make appropriate recommendations to the Council.
- (2) If the Council or a Special Committee finds that a Councillor has breached a provision of this Code, the Council may;
  - a. Issue a formal warning to the Councillor;
  - b. Reprimand the Councillor;
  - Request the MEC for local government in the province to suspend the Councillor for a period;
  - d. Fine a Councillor; and
  - e. Request the MEC to remove the Councillor from office.

- (3) Any Councillor who has been warned, reprimanded or fined in terms of paragraph (b) or (d) of sub-item (2);
  - May within 14 days of having been notified of the decision of Council appeal to the MEC for Local Government in writing setting out the reasons on which the appeal is based;
  - b. A copy of the appeal must be provided to the Council;
  - c. The Council may within 14 days of receipt of the appeal referred to in paragraph (b) make any representation pertaining to the appeal to the MEC for Local Government in writing;
  - d. The MEC for Local Government may, after having considered the appeal, confirm, set aside or vary the decision of the Council and inform the Councillor and the Council of the outcome of the appeal.
- (4) The MEC for Local Government may appoint a person or a committee to investigate an alleged breach of a provision of this Code and to make a recommendation on whether the Councillor should be suspended or removed from office;
- (5) The Commission Act, 1947 (Act No. 8 of 1947), or, where appropriate, applicable provincial legislation, may be applied to an investigation in terms of sub-item (4);
- (6) If the MEC is of the opinion that the Councillor has breached a provision of this Code, and that such contravention warrants a suspension or removal from office, the MEC may:
  - a. Suspend the Councillor for a period and on conditions determined by the MEC, or
  - b. Remove the Councillor from office.
- (7) Any investigation in terms of this item must be in accordance with the Rules of natural justice.

#### 4. APPLICATION OF ITEM 13 OF THE CODE OF CONDUCT

(1) The obligation of the Chairperson of the Municipal Council in terms of item 13(1) of the Code of Conduct to authorize an investigation of

CONTINUES ON PAGE 258 OF BOOK 3

Printed by and obtainable from the Government Printer, Bosman Street, Private Bag X85, Pretoria, 0001. Contact Centre Tel: 012-748 6200. eMail: info.egazette@gpw.gov.za Publications: Tel: (012) 748 6053, 748 6061, 748 6065



# KwaZulu-Natal Province KwaZulu-Natal Province Isifundazwe saKwaZulu-Natali

### Provincial Gazette • Provinsiale Koerant • Igazethi Yesifundazwe

(Registered at the post office as a newspaper) • (As 'n nuusblad by die poskantoor geregistreer) (Irejistiwee njengephephandaba eposihhovisi)

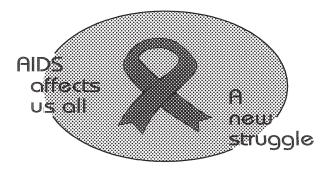
Vol: 15

#### **PIETERMARITZBURG**

1 JULY 2021 1 JULIE 2021 No: 2301

Part 3 of 3

### We all have the power to prevent AIDS



Prevention is the cure

AIDS HEWUNE

0800 012 322

DEPARTMENT OF HEALTH

N.B. The Government Printing Works will not be held responsible for the quality of "Hard Copies" or "Electronic Files" submitted for publication purposes





- the facts and circumstances of an alleged breach does not preclude that Chairperson from conducting the investigation personally;
- (2) When an investigation of an alleged breach has been completed, the Chairperson of the Municipal Council must notify the Councillor in writing of the allegations against him or her and give the Councillor writing of the allegations against him or her and give the Councillor an opportunity to respond to the said allegations in writing;
- (3) The written notification must at least contain the following: The specific item or items alleged to have been breached;
  - a. The time period for a written response; and
  - b. The right to request any relevant documentation or information.
- (4) A period of 14 (fourteen) days is a reasonable period to allow for a response from the Councillor concerned;
- (5) The Chairperson of the Municipal Council must report the matter to the first meeting of the Municipal Council once an investigation has been authorized and a Councillor has been given an opportunity to respond to the allegations against him or her;
- (6) The outcome of the said investigation and the Council's decision on the matter must be reported to the MEC, which report, together with the Council's resolution on the matter, must be forwarded to the MEC within fourteen days of the Council's decision.

#### 5. APPLICATION FOR ITEM 14 OF THE CODE OF CONDUCT

- (1) Should Council decide to establish a Special Committee to investigate matter and make recommendations, the following must be taken into account when the Special Committee is constituted;
  - a. The Committee must comprise, as far as possible, of fellow Councillors:
  - b. The Committee must not be one of the Council's Standing Committees:
  - c. Any person involved in the preliminary investigation must not be a member of the Committee

- d. The Council must strive to have equitable political representation on the Committee; and
- e. The Committee itself must elect a Chairperson;
- (2) Prior to a hearing taking place, the Councillor must be notified in writing of the intention to conduct a hearing;
- (3) The Councillor must be given at least 21 (twenty one) days written notice of the hearing;
- (4) The notification to attend the hearing must contain, at least, the following:
  - a. The alleged breach;
  - b. The time, date and venue of the hearing;
  - c. The Councillor's right; and
  - d. The implications of a failure to attend the hearing.
- (5) A hearing must be conducted by the Special Committee;
- (6) Both parties must be given the opportunity to present their case;
- (7) The hearing must open to the public;
- (8) The hearing must be recorded and such record must contain all particulars related to the hearing including:
  - a. The names of the parties and their representatives;
  - b. The names of the witnesses;
  - c. The plea;
  - d. The evidence led;
  - e. The finding; and
  - f. Any recommended sanction.
- (9) At the end of the hearing the Special Committee must consider all the evidence and make an appropriate finding and recommendation to Council;
- (10) The Council must consider the finding and recommendation of the Special Committee and make a decision as to an appropriate sanction;
- (11) The Council must consider ay mitigating and extenuating circumstances prior to the imposition of a sanction;
- (12) The Council should be consistent with regard to the sanction imposed for similar breaches;

- (13) When deciding on a sanction, Council may consider sanctions imposed for similar breaches at other municipalities;
- (14) The Council should endeavour to ensure that the sanction is proportionate to the breach;
- (15) The Councillor must be notified in writing of the decision of the Council and the said notice must at least contain the following information:
  - a. Whether or not the Councillor has been found guilty of the alleged breach;
  - b. The grounds on which such finding was made;
  - c. The sanction to be imposed; and
  - d. The Councillor's right to appeal to the MEC;
- (16) The Chairperson of the Municipal Council must notify the Councillor of the sanction imposed, if any, within seven days of the decision of the Council.

#### **ADMINISTRATIVE JUSTICE**

#### 6. PRINCIPLES OF ADMINISTRATIVE JUSTICE

All administrative decisions of a municipality must comply with the provision of the Promotion of Administrative Justice Act, 2000 (Act No. 3 of 2000), and before taking an administrative decision that affects an individual, the municipality must do the following;

- Give adequate notice of the proposed administrative decision, by timeously informing the affected person of the decision it proposes taking;
- (2) Allow the affected person a reasonable opportunity to make representations in writing
- (3) Give the affected person a clear statement of the administrative decision;
- (4) Give the affected person an opportunity to present and dispute information and arguments, by personally debating the decision with the decision-making body within the Council;

- (5) Inform the affected person of their right to representation;
- (6) Inform the affected person that they have a right to ask for reasons for the decision taken; and
- (7) Advise the affected person of any internal appeal procedures available to him or her and inform the person of their right to appeal to a court of law.

#### 7. RULES AND PRINCIPLES OF NATURAL JUSTICE

- (1) The rules of natural justice are common law rules applicable to all administrative and quasi-judicial enquiries and hearings, focusing primarily on procedural protection, in that they require a fair procedure to be followed;
- (2) The two basic principles that are fundamental to the rules of natural justice, are the following;
  - a. The affected individual must be given the opportunity to state his or her case before the intended prejudicial action is taken, which is referred to as the audi alteram pertem rule, and this implies that:-
    - Sufficient and timeous notice of the intended action must be given;
    - ii. Reasonable time must be given to prepare a defence;
    - iii. The affected individual must be given a proper opportunity to be heard; and
    - iv. The charge, including any potentially prejudicial fact and consideration, must be communicated to the individual concerned, to allow the rebuttal thereof.
  - b. The investigation and the hearing must be conducted with impartiality, which is referred to as the nemoiudex in sua causa principle, so as to ensure the absence of bias or interest, whether pecuniary or personal, on the part of the decision maker.

# SCHEDULE 3 INFRINGEMENTS AND CIVIL FINES

ORIGINAL: INFRINGEMENTS AND		PROPOSED CIVIL FINES BY THE			
CIVIL FINES	CIVIL FINES		RULES COMMITTEE		
Colum 1	Colum 2 Maximum	1 <sup>ST</sup> BREACH	2 <sup>ND</sup> BREACH	3 <sup>RD</sup> BREACH	
Infringement	Civil Fine/s (ORIGINAL CIVIL FINES BY COGTA)	BREACH	BREACH	BREACH	
(1) Not attending a meeting which the Councillor concerned was required to attend (without apology and/or leave of absence).	2 weeks' salary	Verbal warning	Final written warning	R500	
(2) Failure to remain in attendance at a meeting which the Councillor concerned was required to attend (without being excused by the chair).	2 weeks' salary	Verbal warning	Final written warning	R250	
(3) Failure to withdraw from the proceedings of the Municipal Council or a Committee when a matter in which the Councillor concerned or any spouse, partner or business associate of that Councillor may have any direct or indirect personal or private business interest is considered by the Council or Committee concerned decided that the direct or indirect interest in the matter is trivial or irrelevant.	1 month's salary	determine the			
(4) Failure to disclose full particulars of the benefit of which the Councillor is aware at the first meeting of the Municipal Council at which it is possible for the Councillor to make the disclosure, where his or her spouse, partner, business associate or close family member, has acquired or stood to acquire any direct benefit from a contract concluded with the Municipality	1 month's salary	Be escalated determine the	to Council, for (	Council to	

(5) Without the prior consent of	1 month's	Be escalated t	to Council, for Council to
the Municipal Council, being a party to or beneficiary under a contract for the provision of goods, works or services to the Municipality.	salary	determine the sanction.	
(6) Without the prior consent of the Municipal Council being a party to or beneficiary under a contract involving the performance of any work otherwise than as a Councillor for the Municipality	1 month's salary	determine the	to Council, for Council to sanction.
(7) Requesting, soliciting or accepting any reward, gift or favour for voting or not voting in a particular manner on any matter before the Municipal Council or before a Committee of which that Councillor is a member.	1 month's salary	Be escalated to Council, for Council to determine the sanction.	
(8) Requesting, soliciting or accepting any reward, gift or favour for persuading the Municipality in regard to the exercise of any power, function or duty	1 month's salary	Be escalated to Council, for Council to determine the sanction.	
(9) Requesting, soliciting or accepting any reward, gift or favour for making a representation to the Municipality	1 month's salary	Be escalated to Council, for Council to determine the sanction.	
(10)Requesting, soliciting or accepting ant reward, gift or favour for disclosing privileged or confidential information	6 month's salary	Be escalated to Council, for Council to determine the sanction.	
(11)Interfering in the management or administration of the Municipal Administration unless mandated by resolution of the Municipal Council	3 month's salary	Final written warning.	Be escalated to Council for determination.
(12)Using the position or privileges of a Council for private gain or to improperly benefit another person	6 month's salary	Be escalated to Council, for Council to determine the sanction.	
(13)Using privileged or confidential information obtained as a Councillor for private gain or to improperly benefit another person	6 month's salary	Be escalated to Council, for Council to determine the sanction.	

(14)Without the permission of the Municipal Council or of the Committee concerned disclosing any privileged or confidential information of the Municipality in any matter whatsoever.	6 weeks' salary	Be escalated determine the	to Council, for (	Council to
(15)Giving or purporting to give any instruction to any employee of the Municipality except when authorized to do so by resolution of the Municipal Council	3 weeks' salary	Final written warning.	Be escalated t Council to det sanction.	
(16)Obstructing or attempting to obstruct the implementation of any decision of the Municipal Council or a Committee by an employee of the Municipality	6 weeks' salary	determine the		
(17)Encouraging, soliciting or participating in any conduct which would cause or contribute to maladministration in the Municipality.	3 weeks' salary	Final written warning	Be escalated t Council to det sanction.	ermine the
(18)Using, taking, acquiring or benefitting from taking advantage of any property or asset owned, controlled, or managed by the Municipality to which the Councillor concerned has no right.	6 weeks' salary	Be escalated determine the	to Council, for (	Council to
(19)Assaulting any person on municipal premises or on municipal business or using vulgar/abusive language.	3 month's salary	Be escalated determine the	to Council, for ( sanction.	Council to
(20)Stealing any property from municipal premises.	5 month's salary	Be escalated determine the	to Council, for ( sanction.	Council to
(21)Malicious injury to municipal property.	3 weeks' salary	Be escalated determine the	to Council, for ( sanction.	Council to
(22)Being under the influence of alcohol or intoxicating drugs or partaking of alcohol or intoxicating drugs at any meeting of the Council or Committee of the Council.	2 weeks' salary	Verbal warning	Final written warning	Be escalated to Council, for Council to determine the sanction.
(23)Failing to fall silent when the Presiding Officer, Speaker or Chairperson speaks or rises during a meeting.	2 weeks' salary	Verbal warning	Final written warning	Be escalated to Council, for Council to determine the sanction.

(24)Failing to obey any ruling, order or directive of the Presiding Officer, Speaker or Chairperson at any meeting of the Council or any Committee of the Council.	2 weeks' salary	Verbal warning	Final written warning	Be escalated to Council, for Council to determine the sanction.
(25) Failing to leave the Chamber or Committee room when ordered to do so by the Presiding Officer, Speaker or Chairperson.	2 weeks' salary	Verbal warning	Final written warning	Be escalated to Council, for Council to determine the sanction.
(26)Failure by a Councillor to declare to the Municipal Manager in writing his/her financial interests in terms of Section 7 of Schedule 1 of Local Government: Municipal Systems Act, 2000 (Act No. 32 of 2000).	2 weeks' salary	Final written warning.	Be escalated to Council to det sanction.	•

### SCHEDULE 4 CLARIFICATION: A POINT OF ORDER (SECTION 39)

**Definition:** It is in fact an appeal to the Chairperson for his or her ruling on a matter concerning the conduct of a meeting. The Chairperson's decision is final and in any event he has discretion to accept the point of order or not.

#### Clarification:

- (1) A point of order is a question raised with a view of calling attention to any departure from the prescribed modes of proceeding in debates;
- (2) A Councillor whether he has spoken on the matter under discussion or not, may rise to a point of order or in explanation;
- (3) Such explanation shall be confined to some material part of the discussion which may have been misunderstood;
- (4) A Councillor so rising shall be entitled to be heard forthwith;
- (5) He must state the point clearly and confine himself strictly to the matter under discussion;
- (6) The ruling of the Chairperson on a point of order, or on the admissibility of a personal explanation shall be final and not open for debate or discussion;
- (7) If a member challenges the ruling of the Chairperson on any point of order, the Chairperson shall direct him to conduct himself properly and to discontinue his speech and resume his seat;

#### **Summary:**

- (1) A point of order can be put at any time during the meeting;
- (2) A point of order can be put regarding:
  - a. Bad language;
  - b. A standing rule not complied with;
  - c. An amendment rule not complied with;
  - d. An amendment that is ultra vires;
  - e. A matter pertaining to the good order; or
  - f. An explanation required.
- (3) A point of order must be phrased as a question.

### SCHEDULE 5 PRIVILEGES AND IMMUNITIES

- (1) Provincial legislation in terms of Section 161 of the Constitution of the Republic of South Africa, 1996, must provide at least;
  - (a) That Councillors have freedom of speech in a Municipal Council and in its committees, subject to the relevant Council's rules and orders as envisaged in Section 160(6) of the Constitution of the Republic of South Africa, 1996; and
  - (b) That Councillors are not liable to civil or criminal proceedings, arrest, imprisonment or damages for:-
    - Anything that they have said in produced before or submitted to the Council or any of its committees; or
    - ii. Anything revealed as a result of anything that they have said in, produced before or submitted to the Council or any of its committees.
- (2) Until Provincial legislation contemplated in subsection (1) has been enacted, the privileges referred to in paragraphs (a) and (b) of subsection (1) will apply to all Municipal Councils in the Province.

Thus signed at Harding, on 28 the day of May 2021.

CLLR M. V. NYATHI	CLLR D. NCIKI	MR W. T. GUMEDE
THE SPEAKER	HW. THE MAYOR	MUNICIPAL MANAGER

#### **MUNICIPAL NOTICE 55 OF 2021**



#### **MSINGA MUNICIPALITY**

### PUBLIC NOTICE CALLING FOR INSPECTION OF SUPPLEMENTARY VALUATION ROLL NO. 10 OF 01 JULY 2020 TO 30 APRIL 2021 AND LODGING OF OBJECTIONS

Notice is hereby given in terms of Section 49(1)(a)(i) of the Local Government: Municipal Property Rates Act, no 6 of 2004, hereinafter referred to as the 'Act' that the supplementary valuation rolls of the financial year 2020/2021 is open for public inspection at the Municipal Offices R33 Main Road, Tugela Ferry, and the Municipal website <a href="www.umsinga.gov.za">www.umsinga.gov.za</a> from 01 July 2021 to 30 July 2021.

An invitation is hereby made in terms of Section 49(1)(a)(ii) read with Section 78(2) of the Municipal Property Rates Act no 6 of 2004, that any owner of property or other person who so desire, may lodge an objection with the municipal Manager in respect of any matter reflected in or omitted from the supplementary valuation roll within the above-mentioned period.

Attention is specifically drawn to the fact that in terms of Section 50(2) of the Act, an objection must be in relation to a specific individual property and not against the supplementary valuation roll as such.

The form for lodging of an objection is obtainable at the aforementioned municipal offices.

The completed forms must be returned to the following address on or hand delivered to the municipal office before the expiry date of the period afforded for public inspection as stated above: The Municipal Manager, Private Bag X 530, Tugela Ferry, 3010

For enquiries please telephone: Miss L Zuma during office hours 033 493 8000/033 493 8029.

SL SOKHELA MUNICIPAL MANAGER

21/06/2021



Notice No. Date: 21/06/2021

UMsinga municipality, is hereby, in terms of section 6 of the Local Government: Municipal Property Rates Act, 2004, has by the way of Resolution No. 17/2021 FC adopted the Municipality's Property Rates By-law set out hereunder.

#### **UMSINGA MUNICIPALITY**

#### **MUNICIPAL PROPERTY RATES BY-LAW**

#### **PREAMBLE**

WHEREAS section 229(1), of the Constitution requires a municipality to impose rates on property and surcharges on fees for the services provided by or on behalf of the municipality;

AND WHEREAS section 13 of the Municipality Systems Act read with section 162 of the Constitution requires a municipality to promulgate municipal by-laws by publishing them in the gazette of the relevant province;

AND WHEREAS section 6 of the Local Government: Municipal Property Rates Act, 2004 requires a municipality to adopt by-laws to give effect to the implementation of its property rates policy, the by-laws may differentiate between the different categories of properties and different categories of owners of properties liable for the payment of rates:

**NOW THEREFORE BE IT ENACTED** by the Council of UMsinga Municipality, as follows:

#### 1. DEFINITION

In this by-law, any word or expression to which a meaning has been assigned in the Local Government: Municipal Property Rates Act, 2004(Act No.6 of 2004), shall bear the same meaning unless the context indicates otherwise.

i) **Municipality's** means Umsinga Municipality;

- ii) **Property Rates Act's** means the Local Government: Municipal Property Rates Act, 2004 (Act No. 6 of 2004)
- iii) Rates Policy` means Umsinga Municipality`s Property Rates Policy adopted by the Council by the (Resolution No.) in terms of section 3(1) of the Local Government: Municipal Property Rates Act, 2004.

#### 2. OBJECTS

The object of this by-law is to give effect to the implementation of the municipality's Rates Policy as contemplated in section 6 of the Municipal Property Rates.

#### 3. THE RATES POLICY

The municipality prepared and adopted a Rates Policy as contemplated in terms of the provisions of section3(1) of the Municipal Property Rates Act. The Rates Policy outlines the municipality's rating practices; therefore, it is not necessary for this By-law to restate and repeat the same thing.

The Rates Policy is hereby incorporated by reference in this By-law. All amendments to the Rates Policy as the Council may approve from time to time, shall be deemed to be likewise incorporated.

The municipality does not levy rates other than in terms of its Rates Policy and the annual promulgated resolution levying rates which reflects the cent amount in the Rand rate for each category of rateable property.

The Rates Policy is available at:

- Municipal offices
- Municipal website
- Soft copies

#### 4. CATEGORIES OF RATEABLE PROPERTIES

The Rates Policy provides for categories of rateable properties determined in terms of section 8 of the Act.

### 5. CATEGORIES OF PROPERTIES AND CATEGORIES OF OWNERS OF PROPERTIES.

The Rates Policy provides for categories of properties and categories of owners of properties for the purposes of granting relief measures (exemptions, reductions and rebates) in terms of section 15 of the Act.

#### 6. ENFORCEMENT OF THE RATES POLICY

The municipality's Rates Policy is enforced through the municipality's Credit Control and Debt Collection Policy and any further enforcement mechanisms stipulated in the Act and the Municipality's Rates Policy.

#### 7. SHORT TITLE AND COMMENCEMENT

This by-law is called the Umsinga Municipal Property Rates By-law and takes effect on 1July 2021 to 30 June 2022.

21/06/2021

SL SOKHELA MUNICIPAL MANAGER



#### **UMSINGA MUNICIPALITY**

RESOLUTION LEVYING PROPERTY RATES IN TERMS OF SECTION 14 OF THE LOCAL GOVERNMENT: MUNICIPAL PROPERTY RATES ACT, 2004. (ACT NO.6 of 2004).

Notice No. Date: 23/06/2021

#### **UMSINGA LOCAL MUNICIPALITY**

# RESOLUTION LEVYING PROPERTY RATES FOR THE FINANCIAL YEAR 1 JULY 2021 TO 30 JUNE 2022

Notice is hereby given in terms of section 14(1) and (2) of the Local Government: Municipal Property Rates Act, 2004; that at its meeting of 26/05/2021, the Council resolved by way of Council Resolution number 17/202 FC, to levy the rates on properties reflected in the schedule below with effect from 1 July 2021.

Category of Property	Ratio	Cent amount in the Rand rate determined for the relevant property category
Agricultural Properties	0.25	0.0035
Business and Commercial Properties	2.00	0.0282
Communal Properties	1.00	0.0141
Industrial Properties	2.00	0.0282
Municipal Properties	0.0	0.00
Place of Worship	0.0	0.00
Public Benefit Organisation Properties	0.25	0.0035
Public Service Infrastructure Properties	0.25	0.0035
Public Service Purpose Properties	2.20	0.0310

Residential Properties	1:1	0.0141
Vacant Land	2.00	0.0282

#### **EXEMPTIONS, REDUCTIONS AND REBATES**

#### 1. Residential Properties

For all residential properties, the municipality will not levy a rate on the first **R55000-00** of the Property's market Value. The **R55 000-00** is inclusive of **R15 000-00** statutory impermissible rate as per section 17(1)(h) of the Municipal Property Rates Act.

# Rebates in Respect of a category of owners of property are as follows (Extracted from Rates Policy)

- 9.1 The municipality has considered the need and desire to grant relief to specific categories of owners of properties and owners of specific categories of properties with a view to providing appropriate measures to alleviate the rates burden on them. The Municipality therefore grants Exemptions, Rebates and Reductions, on categories of owners, based on local conditions and circumstances. No category of owner shall qualify for multiple rebates.
- 9.2 The municipality will not grant relief in respect of the payment of rates other than by way of an exemption, rebate or reduction provided for in this policy and granted in terms of section 15 of the Act to:
  - **9.2.1** A specified category of property; or
  - **9.2.2** A specified category of owner of property as provided for hereunder.
- 9.3 The municipality will not grant relief to the owners of property on an ad hoc or individual basis. For the purposes of rates policy, the Municipality has determined the following categories of owners (of property) COOP with criteria for relief measures included under Part 10
  - 1. Indigent Owner
  - 2. Pensioner Owner
  - 3. Child Headed Household
  - 4. Property owned by public benefit organisation

- 5. Owners of properties affected by a disaster or other serious adverse social or economic conditions
- 6. Owner of a nature reserve / conservation area / national heritage property
- 7. Developer who owns property within the municipality
- 8. Owner of Bed and Breakfast, guest houses and back packer lodge
- 9. Owner of residential property
- 10. Owner of Communal Property as defined in the rates policy
- 11. Land Reform Beneficiary Owner
- 12. Business or Industrial owner with a lease on Ingonyama Trust owned land

### PART TEN: CRITERIA FOR GRANTING RELIEF MEASURES FOR CATEGORIES OF OWNERS OF PROPERTY.

The municipality has identified the following use categories of properties and the requisite criteria for the purposes of granting exemptions, rebates or reductions to the owners of these categories of property in terms of section 15 of the Act:

10.1 Indigent Owners			
10.1.1 Criteria	In ord	In order to qualify as an indigent owner, the owner must:	
	(a) Be the sole owner of the property or own the propert jointly with his/her spouse;		
	(b)	Live permanently on the property;	
	(c) Not own any other property within the municipality;		
	(d) Have an income threshold of R3200-00 as defined in the Indigent Policy and be listed in the Indigent Register;		
	(e)	Make application annually on the prescribed form and within the prescribed period and submit a valid RSA bar coded ID	
10.1.2 Relief Granted	Exempted from paying Property Rates to qualifying applicants		

10.2 Pensioner Owners			
10.2.1 - Criteria	In o	In order to qualify as a pensioner owner, the owner must:	
	(a)	Be at least 60 years of age;	
	(b)	For a residential category of property be the sole owner of the property or own the property jointly with his/her spouse;	
	(c) Not be granted more than one pensioner rebate at a time; (d) Live permanently on the property;		
	(e)	Make application annually on the prescribed form and within the prescribed period and submit a valid RSA bar coded ID	
10.2.2 – Relief Granted		uction in the market value e property: R100,000	

10.3 Child-Headed Households			
10.3.1 Criteria	A household may be recognized as a child-headed household if it is deemed to fit the definition as contained at the beginning of this policy, and the owner must -		
	(a) Live permanently on the pr	operty;	
	(b) Not own any other property within the municipality;		
	(c) Make a written application annually on the prescribed form and within the prescribed period and submit a valid RSA bar coded ID.		
10.3.2 Relief Granted	Exempted from paying Property Rates to qualifying applicants		

10.4 Properties Owned b	10.4 Properties Owned by Public Benefit Organizations (PBO)		
10.4.1 Criteria	In order to qualify owners shall be registered as a Public Benefit Activities as listed in Part 1 of the 9 <sup>th</sup> Schedule to the Income Tax Act and must -		
	(a)	Make application in writing annually in the prescribed format;	
	(b) Provide proof of ownership of the property registration as a Public Benefit Organization in term the Income Tax Act conducting one or more of following specified public benefit activities listed in Fof the 9th Schedule:		
		<ul><li>welfare and humanitarian; or</li><li>health care; or</li><li>education.</li></ul>	
	(c)	Owners of property meeting the criteria shall pay the PBO category of property tariff as published annually.	
10.4.2 Relief Granted	The PBO tariff would comply with prescribed ratios.		

<u>Note</u>: It is noted that this position is motivated by the need for non-profit organizations who are not registered in terms of the 9<sup>th</sup> schedule, Income Tax Act, to register with SARS in order to be eligible for rates relief.

10.5 Owners of proper or economic cond		ected by a disaster or other serious adverse social
10.5.1 Criteria	The owner of any category of property may make application for the consideration of a reduction in the municipal valuation of his/her property as contemplated in section 15 of the Act, where it is contended that the market value of the property is being affected by -	
	(a)	A disaster within the meaning of the Disaster Management Act (57 of 2002); or
	(b) Any other serious adverse social or economic conditions as may be defined and determined by the Council.	
	(c)	To retain the relief the owner must apply annually for a review in April, preceding the year of rates implementation. The municipal valuer may at his/her discretion amend the market value if the property is reinstated and deemed habitable.
10.5.2 Relief Granted	The relief provided will be in the form of a reduction in the municipal valuation of the property in relation to a certificate issued for this purpose by the Municipal Valuer, effective from the date of the disaster.	
	The resultant reduction in the quantum of the rates payable will be for the current financial year only and calculated on a pro-rata basis from the date of the disaster or adverse conditions to the end of the financial year.	

10.6 Owners of nature reserves / conservation areas / national heritage property		
10.6.1 – Criteria	Owners of Nature Reserves, Conservation areas and National Heritage property which are proclaimed in terms of National legislation can qualify for a rates concession, subject to an application and evidence being submitted by the owner and on approval by the municipality. (Protected Areas)	
	(a)	Existing and Newly Proclaimed Nature Reserves / Conservation areas / National Heritage Property may qualify for a concession upon application and production of the relevant evidence of Proclamation by the owner.
	(b)	Nature Reserves/ conservation areas not Proclaimed and without evidence of Proclamation as aforesaid, shall be categorised and rated as vacant land or agricultural property based on the definitions and at the discretion and determination of the municipal valuer.
	(c)	The applicant must attach evidence and information in support of their application claiming Nature reserve or conservation status.
	(d)	An area within a municipality may also be classified as a nature reserve, conservation area or heritage property for the purpose of rating if on application by the owner –
		i) The municipality considers that the areas is environmentally sensitive and of significant importance;
		ii) The land is zoned for conservation purposes or an environmental servitude has been registered in favour of the Municipality over the environmentally sensitive area, and;
		iii) The landowner, with the assistance of the Municipality, prepares and implements an approved management plan aimed at protecting and improving the local environment.
	(e)	In cases where a Nature reserve, Conservation area or heritage property is developed and is used for more than one purpose the municipal valuer will apply the multiple purpose use approach in terms of sections 9 (1) (c), 8 (2) (i) and apportion the different use values in terms section 9 (2) of the Act.
10.6.2 – Relief Granted		es exemption over whole ortion of the property

10.7 Developers who own	10.7 Developers who own property within the municipality		
10.7.1 – Criteria	In order to stimulate Development in certain key development nodes of the municipality, which are identified and defined by the municipality's approved Economic Spatial Plan, Developers shall be afforded a rebate, as approved by Council at its annual budget, subject to the following criteria -		
	(a)	The development must fall within a development node approved by Council and must be Council approved investment development;	
	(b)	The developer must register the development for the rebate at least (four months) prior to the submission of building plans to the Planning and Development Department;	
	(c)	The rebate will apply to the development land only;	
	(d)	The developer must submit a report at the end of the Municipal financial year indicating the progress of development;	
	(e)	The rebate –	
		<ul> <li>a) shall be limited to three years from the date the development plan is approved,</li> <li>b) shall only apply to the development land owned by the developer in accordance with the applicable rates account on which plans have been approved by the municipality</li> <li>c) excludes bulk services development.</li> </ul>	
	(f)	Major national projects undertaken by the State or organ of State may be granted a rebate as determined by the Council.	
10.7.2 Rebate Granted	Perc	centage Rebate: 40%	

10.8 Bed and Breakfast, gu	est h	ouses and back packer lodges
10.8.1 – Criteria	On Application, Bed and Breakfast, Guesthouse establishments, and Back-packers lodges may receive a rebate as determined by Council at its annual budget. All other accommodation establishments operating as a business will not qualify for a rebate.	
	(a)	For the types listed an annual application must be made by 30 April preceding the start of the new financial year for which relief is sought.
	(c)	A Bed & Breakfast / Guesthouse / Back-packer lodge must be registered with Tourism KwaZulu – Natal and a local Community Tourism Organisation (CTO). In the absence of a CTO, then the establishment must be registered with a recognised Tourism Industry body;
	(d)	A Bed & Breakfast / Guesthouse / Back-packer lodge must offer accommodation facilities and dining facilities only to registered guests. Establishments that in addition, offer conferencing, spa's, hair salons etc. will not qualify;
	(e)	For the types listed the applicant must provide details of the establishment in respect of total size of developed property, total number of rooms, and facilities available;
	(f)	To qualify the use and improvements must be legally approved by the municipality.
10.8.2 – Rebate Granted		centage Rebate: 25% ate on the Rates Payable.

10.9 Residential Proper Valuation Threshol	ties with a Market Value Below a Prescribed Municipal
10.9.1 Criteria	It is recorded that in terms of section 17(1)(h) of the Act that the levying of rates on the first R15,000 of the market value of a residential property is impermissible.
	The municipality can adopt a further discretionary value reduction in addition to the mandatory R15,000 for all residential category of property. The total value reduction for all residential category of property adopted by the municipality, is known as the threshold value. Rates are exempted up to the threshold value amount which is determined annually through the municipal budgetary process. The threshold amount of R55 000-00 was declared in 2021.2022 Financial year.
10.9.2 Relief Granted	The owner of a property in meeting the above criteria is exempted from the payment of rates on the threshold value determined by the Council in terms of its annual budget adopted.  R55 000-00 = 15 000-00 + R40 000-00

10.10 Owners of Communal property as defined in the rates policy		
10.10.1 – Criteria	The owner/s of Communal property may qualify for a rates rebate, subject to completing and applying for assessment and approval by the municipality.	
	(a)	The owner must annually make application to the municipality by 31 July for the rates rebate consideration.
	(b)	The application must be signed by the owner or if there is more than one owner or owned by company or trust, signed by the authorised representative which must accompany a resolution authorising the representative to sign on behalf of the entity.
	(c)	Additional information may be required by the municipality in support of the application as determined by the municipality pertaining to property rights and use/s of the communal property if the property is used for more than one purpose.
	(d)	The communal property owner may be required to submit a building development management strategy to support compliance with municipal by-laws, regulations and legislation.
	(e)	In cases where the communal property is used for more than one purpose, rates will be determined subject to sections 8(2)(i) and 9 (1) (c) read with the rates policy, based on the apportioned values of the different uses in terms section 9 (2) of the Act.
10.10.2 – Relief Granted	Perc	centage Rebate – 100%

10.11 Land Reform Beneficiary Owner			
10.11.1 Criteria	In order to qualify as a land reform beneficiary, the owner must:		
	(a)	Be the sole owner of the jointly with his/her spouse;	property or own the property
	(b)	Live permanently on the p	roperty;
	(c)	Not own any other propert	y within the municipality;
	(d)	1	of land reform beneficiary and pof of ownership in terms the ecognition;
	(e)	· · ·	y on the prescribed form and od and submit a valid RSA bar
10.11.2 Relief Granted	Fully exempted to qualifying applicants		Governed by legislative relief - section 17(1)(g) of the Act. Rates will become liable and levied in accordance with the legislation.

10.12 Business and indu	ustrial	land used with a lease on Ingonyama Trust (IT) owned
10.12.1 Criteria	In order to qualify for a rebate as a business owner with a lease on IT owned land the following criteria is applicable:	
	(a)	Must have a valid lease agreement with the Ingonyama Trust Board signed by the parties and submit a copy to the municipality. The lease is for any land that is subject to an agreement of lease for a period in excess of 10 years, which is registered with the Ingonyama Trust Board;
	(b)	The applicant must provide proof of payment for the lease rental to Ingonyama Trust;
	(c)	The buildings and land used for the business or industry must be approved by the municipality;
	(d)	The category of property will be recognised as Business and Commercial or Industrial as the case may be;
	(e)	Make application annually on the prescribed form and within the prescribed period and submit a valid RSA bar coded ID
10.12.2 Relief Granted	Reba	ate – 25%

### The above rates relief application criteria for categories of owner of property shall be subject to the following conditions –

- (i) All applications for relief must be in writing in the formal application letter of prescribed form of the municipality and must reach the Municipality in accordance with the rates policy criteria and adopted council budget resolutions for the year of rates implementation;
- (ii) The Municipal Manager or his/her nominee must process and approve compliant applications;
- (iii) The Municipality retains the right to refuse a rebate, reduction or exemption if the details supplied on the application form are incomplete, incorrect or false;
- (iv) Where applicable for relief the use of any land or buildings, or any part thereof, shall not be for the private pecuniary benefit of any individual, whether as a shareholder in a company or otherwise;
- (v) Where applicable for relief, if during the currency of any financial year, any such land or building is used for any purpose other than the purpose for which it was so exempted or relief granted, the Municipality shall impose rates thereon or on such portion so used, at a rate proportionate to the period of such use; and
- (vi) Once the Application is granted, the Applicant is required to submit annually, an affidavit confirming the use or ownership of the property as the case may be.

#### PART SEVENTEEN: NEWLY RATED PROPERTY

- **17.1** Any property which has not previously been rated must be phased in over a period of three financial years subject to the condition that:
  - 17.1.1 property registered in the name of a land reform beneficiary must be phased in after the exclusion period referred to in section 17(1)(g) of the Act;
  - **17.1.2** The phasing in period shall be as set out in the following table:

#### Applicable rates for newly rateable properties to be phased in over three years

Year	Percentage Rates Payable
First	25%
Second	50%

Full details contained in the Rates Policy is available on the Municipal Offices, Municipal Website <a href="https://www.umsinga.gov.za">www.umsinga.gov.za</a> and also in soft copies.

NAME : SL SOKHELA

**DESIGNATION**: MUNICIPAL MANAGER

**PRIVATE BAG X530** 

**TUGELA FERRY** 

3010

TEL :033 493 8000

FAX :033 493 0766

EMAIL: senzo.sokhela@umsinga.gov.

#### **MUNICIPAL NOTICE 56 OF 2021**

#### MAPHUMULO LOCAL MUNICIPALITY (KZN294)



RESOLUTION ON LEVYING PROPERTY RATES IN TERMS OF SECTION 14 OF THE LOCAL GOVERNMENT: MUNICIPAL PROPERTY RATES ACT, 2004. (ACT NO. 6 OF 2004).

### RESOLUTION LEVYING PROPERTY RATES FOR THE FINANCIAL YEAR 1 JULY 2021 TO 30 JUNE 2022

Notice is hereby given in terms of section 14(1) and (2) of the Local Government: Municipal Property Rates Act, 2004; that the Council resolved by way of council resolution, to levy the rates on property reflected in the schedule below with effect from 1 July 2021

#### COUNCIL RESOLUTION NUMBER: MAPCO: 97/14/21 DATE 28 MAY 2021

Property Rates Tariff (Cent amount in the Rand decimal)	
0.006741	
0.053928	
0.026964	
0.053928	
0.053928	
0	
0	
0	
0.006741	
0.004584	
0.053928	
0.026964	
0.048535	

Full details of the Council resolution and rebates, reductions and exclusions specific to each category of owners of properties or owners of a specific category of properties as determined through criteria in the municipality's rates policy are available for inspection on the municipality's offices, website <a href="https://maphumulo.co.za">https://maphumulo.co.za</a> and all public libraries.

P.N. MHLONGO

MUNICIPAL MANAGER

MR 711 LOT 152/153

Maphumulo

4470

#### **MUNICIPAL NOTICE 57 OF 2021**

Date 31

May 2021

Nongoma Local Municipality, hereby, in terms of section 6 of the Local Government: Municipal Property Rates Act, 2004, has by way of NMC107/2020/21 adopted the Municipality's Property Rates By-law set out hereunder.

#### **NONGOMA MUNICIPALITY**

#### **MUNICIPAL PROPERTY RATES BY-LAW**

#### **PREAMBLE**

WHEREAS section 229(1) of the Constitution requires a municipality to impose rates on property and surcharges on fees for the services provided by or on behalf of the municipality.

AND WHEREAS section 13 of the Municipal Systems Act read with section 162 of the Constitution requires a municipality to promulgate municipal by-laws by publishing them in the gazette of the relevant province.

AND WHEREAS section 6 of the Local Government: Municipal Property Rates Act, 2004 requires a municipality to adopt by-laws to give effect to the implementation of its property rates policy; the by-laws may differentiate between the different categories of properties and different categories of owners of properties liable for the payment of rates.

NOW THEREFORE IT IS ENACTED by the Council of the Nongoma Local Municipality Municipality, as follows:

#### 1. **DEFINITIONS**

In this By-law, any word or expression to which a meaning has been assigned in the Local Government: Municipal Property Rates Act, 2004 (Act No. 6 of 2004), shall bear the same meaning unless the context indicates otherwise-

'Municipality' means Nongoma Local Municipality.

'Municipal Property Rates Act' means the Local Government: Municipal Property Rates Act, 2004 (Act No 6 of 2004).

**'Rates Policy'** means the Nongoma Local Municipality's property rates policy adopted by the Council in terms of section 3(1) of the Local Government: Municipal Property Rates Act, 2004.

#### 2. OBJECTS

The object of this By-law is to give effect to the implementation of the municipalities. Rates Policy as contemplated in section 6 of the Municipal Property Rates Act.

#### 3. THE RATES POLICY

The municipality prepared and adopted a Rates Policy as contemplated in terms of the provisions of section 3(1) of the Municipal Property Rates Act. The Rates Policy outlines the municipality's rating practices; therefore, it is not necessary for this By-law to restate and repeat same.

The Rates Policy is hereby incorporated by reference in this By-law. All amendments to the Rates Policy as the Council may approve from time to time, shall be deemed to be likewise incorporated.

The Municipality does not levy rates other than in terms of its Rates Policy and the annually promulgated resolution levying rates which reflects the cent amount in the Rand rate for each category of rateable property.

The Rates Policy is available at Municipal Offices (Revenue Section) and in the municipal website www.nonoma municipality.gov.za

#### 4. CATEGORIES OF RATEABLE PROPERTIES

The Rates Policy provides for categories of rateable properties determined in terms of section 8 of the Act.

### 5. CATEGORIES OF PROPERTIES AND CATEGORIES OF OWNERS OF PROPERTIES

The Rates Policy provides for categories of properties and categories of owners of properties for the purposes of granting relief measures (exemptions, reductions, and rebates) in terms of section 15 of the Act.

#### 6. ENFORCEMENT OF THE RATES POLICY

The Municipality's Rates Policy is enforced through the municipality's Credit Control and Debt Collection Policy and any further enforcement mechanisms stipulated in the Act and the Municipality's Rates Policy.

#### 7. SHORT TITLE AND COMMENCEMENT

This By-law is called the Nongoma Local Municipal Property Rates By-law and takes effect on the date on which it is published in the *Provincial Gazette*.

Printed by and obtainable from the Government Printer, Bosman Street, Private Bag X85, Pretoria, 0001. Contact Centre Tel: 012-748 6200. eMail: info.egazette@gpw.gov.za Publications: Tel: (012) 748 6053, 748 6061, 748 6065