

KwaZulu-Natal Province KwaZulu-Natal Provinsie

ISIFUNDAZWE SAKWAZULU-NATALI

Provincial Gazette • Provinsiale Koerant • Igazethi Yesifundazwe

(Registered at the post office as a newspaper) • (As 'n nuusblad by die poskantoor geregistreer) (Irejistiwee njengephephandaba eposihhovisi)


Vol: 15

submitted for publication purposes

PIETERMARITZBURG 9 DECEMBER 2021 9 DESEMBER 2021

No: 2349

Part 1 of 2



a

IMPORTANT NOTICE:

The Government Printing Works will not be held responsible for any errors that might occur due to the submission of incomplete / incorrect / illegible copy.

NO FUTURE QUERIES WILL BE HANDLED IN CONNECTION WITH THE ABOVE.

Contents

	Gazette No.	Page No.
GENERAL NOTICES • ALGEMENE KENNISGEWINGS		
be allocated	o: To 2349	3
KwaZulu-Natal Land Administration and Immovable Asset Management Act (2/2014): Notice in terms of Section 5 (3) of the Act Road Carrier Permits: KwaZulu-Natal	2349 2349	4 5
	Environmental Impact Assessment Regulations 2014 (as amended): Notice of the Environmental Impact Assessment Process for the Greater Amaoti Housing Development, Ethekwini Municipality EDTEA Ref No be allocated	No. GENERAL NOTICES • ALGEMENE KENNISGEWINGS Environmental Impact Assessment Regulations 2014 (as amended): Notice of the Environmental Impact Assessment Process for the Greater Amaoti Housing Development, Ethekwini Municipality EDTEA Ref No: To be allocated PROVINCIAL NOTICES • PROVINSIALE KENNISGEWINGS KwaZulu-Natal Land Administration and Immovable Asset Management Act (2/2014): Notice in terms of Section 5 (3) of the Act 2349

GENERAL NOTICES • ALGEMENE KENNISGEWINGS

GENERAL NOTICE 23 OF 2021

SiVEST Environmental Division						
NOTICE OF THE ENVIRONMENTAL IMPACT ASSESSMENT PROCESS FOR THE GREATER AMAOTI HOUSING DEVELOPMENT, ETHEKWINI MUNICIPALITY EDTEA Ref No: To be allocated						
Notice is given in terms of Regulation 41 of the Environmental Impact Assessment Regulations 2014 (as amended on 7 th April 2017), made under Section 44 of the National Environment Management Act (Act No. 107 of 1998), of intent to carry out the following activity:						
Type of activity: The Greater Amaoti Housing Development entails the in-situ upgrade, formalisation and development of the Greater Amaoti area which is located within the Inanda, Ntuzuma and KwaMashu area, approximately 20km north of Durban. The total extent of the proposed development site is approximately 1235,59 ha and aims at delivering approximately 20 000 Greenfield and Brownfield residential units together with supporting infrastructure and social facilities. The following land uses are proposed for the development:						
 Mixed Use Development; High Density Residential; Interface Zones; Medium Density Residential; Open Space; Parkway; Road & Pedestrian. 						
Location: The site is located within the eThekwini Municipality, KwaZulu Natal. The site coordinates are:						
 Latitude: 29°40' 41.26" S Longitude: 30° 59' 29.44" E 						
Applicant: eThekwini Municipality						
Type of Assessment: The project falls under the definition of an activity which must follow an Environmental Impact Assessment Process as described in Part 3 of Chapter 4 of the Environmental Impact Assessment Regulations, 2014 (as amended on 7 th April 2017).						
To register as an Interested and / or Affected Party (I&AP), and to comment on the draft Scoping Report please submit your name, contact details and the interest which you have in the application within 30 days from the date of this notice. A copy of the draft Scoping Report can be obtained on the SiVEST website at the following address: http://www.sivest.co.za/Download , or emailed on request. A copy of the report is also available for review at the Amaoti Library. The comment period for the draft Scoping Report will run from 30 November 2021 to 21 January 2022 .						
Consultant to contact: Environmental Related Queries SIVEST Environmental Division Contact: Hlengiwe Ntuli PO BOX 1899, Umhlanga Rocks, 4320 Tel: 011 798 0690 Email: <u>sivest_ppp@sivest.co.za</u>						
IN ORDER TO ENSURE THAT YOU REGISTER YOUR INTEREST AS AN INTERESTED AND/OR AFFECTED PARTY (I&AP), AND TO RECEIVE FURTHER INFORMATION REGARDING THE EIA PROCESS; PLEASE SUBMIT IN WRITING YOUR NAME, CONTACT INFORMATION AND INTEREST IN THE MATTER TO THE CONTACT PERSON ON OR BEFORE THE 21 ST OF JANUARY 2022. PLEASE NOTE THAT THIS IS NOT A HOUSING REGISTRATION/JOB APPLICATION PROCESS						
SiVEST is committed to complying with the requirements as set out in terms of POPIA.						
I.T.O POPIA, you hereby declare and confirm that you, as an I&AP providing information, consent for your information to be gathered, stored and distributed for the purpose of this project.						

KWAZULU-NATAL LAND ADMINISTRATION AND IMMOVABLE ASSET MANAGEMENT ACT, 2014 (ACT No. 2 OF 2014)

NOTICE IN TERMS OF SECTION 5 (3) OF THE KWAZULU-NATAL LAND ADMINISTRATION AND IMMOVABLE ASSET MANAGEMENT ACT, 2014 (ACT NO. 2 OF 2014)

he, Member of the Executive Council for Human Settlements and Public Works of the KwaZulu-Natal Provincial Government hereby give notice of the intention to dispose the below mentioned properties by way of Donation, to the Greater Kokstad Municipality for renovation and In terms of Section 5 (2) of the KwaZulu-Natal Land Administration and Immovable Asset Management Act, 2014 (Act No. 2 of 2014), efurbishment purposes.

		PR	10	Land & Building	IC	Land & Building		10	inotice to the	-	Ξ1	34	0	F	20	21
Magisterial	District	Harry Gwala		Harry Gwala		Harry Gwala	•		ublication of this							
Current	Usage	Testing	Grounds	Testing	Grounds	Testing	Grounds		davs of the pi							
Current	Zoning	Industrial		Industrial		Industrial			thin thirty (30)		5					
Applicable	rights	None		None		None			n be made. wit	for considerati						
Title Deed	No	T24910/1980		T11755/1980 None		T11755/1980			sed disposal ca	ress hereinder						
Extent		3876m²		3876m²		3876m²			to the propo:) at the addr	ן מו וווס מטטו					
Registration	DIVISION	ES		ES		ES			t with regard t	KwaZulu-Natal	ואאמבטוט-ואמומי			_		DOCTA
No. Property	description	Erf 53 Kokstad		Erf 60 Kokstad		Erf 61 Kokstad			Written representations with regard to the proposed disposal can be made. within thirty (30) davs of the publication of this notice to the	Head: Public Works (KwaZulli-Natal) at the address hereinder for consideration			Contact details	Head: Public Works KZN		
No.		.		2.		З.			_	-	-		-1	-		

This gazette is also available free online at www.gpwonline.co.za

<u>S POSTAL ADDRESS</u>	Private Bag X9041	treet PIETERMARITZBURG	3200
PHYSICAL ADDRESS	O.R. Tambo House	191 Prince Alfred Street	Pietermaritzburg

Attention: Mr. S. Tsama: Director: Disposals (033) 260 4204

PROVINCIAL NOTICES • PROVINSIALE KENNISGEWINGS

PROVINCIAL NOTICE 135 OF 2021

		transport Department: Transport Province of KwaZulu-Natal		GAZETTE LGKZNG28-2021-NOV REGION: ALL		
1)	Application Nun	nber: APP0134197	2)	Gazette Number: LGKZNG28-2021-NOV		
3)	Applicant: MN D ID NO. 62052456 Association: NC	38084	4)	Applicant Address: PO BOX 436 NQUTHU KWAZULU-NATAL		
5)	Existing Licence ID NO. NOT APP	B Holder: NOT APPLICABLE	6)	3135 Existing Licence Holder Address: NOT APPLICABLE		
7)	Type of applicat	ion: NEW OPERATING LICENCE	8)	Operating Licence Number: NOTAVAILABLE		
9) 11)	Vehicle Type: M Region: UTHUK		10)	1 X 22 (SEATED) + 0 (STANDING)		
12.1						

		transport Department: Transport Province of KwaZulu-Natal		GAZETTE LGKZNG28-2021-NOV REGION: ALL		
1)	Application Nur	nber: APP0134186	2)	Gazette Number: LGKZNG28-2021-NOV		
3)	Applicant: MM E ID NO. 53041452 Association: ZA		4)	Applicant Address: PO BOX 41184 PORT SHEPSTONE		
				4240		
5)	Existing Licence ID NO. NOT APP	e Holder: NOT APPLICABLE PLICABLE	6)	Existing Licence Holder Address: NOT APPLICABLE		
7)	Type of applicat	tion: NEW OPERATING LICENCE	8)	Operating Licence Number: LGKZN1003000618		
9)	Vehicle Type: M		10)	1 X 22 (SEATED) + 0 (STANDING)		
11)	Region: UGU-O	GWINI				
12.1	2100HE21004R1	0054976 - PORT SHEPSTONE TO DURBAN				
	ROAD TO OFF L			BBERDENE, FAFA, UMKOMAAS, AMANZIMTOTI JOINING JOURNEY JRN TO PORT SHEPSTONE OFFLOAD, UMTHWALUME, HIBBERDENE		
12.2	2100HE3202US1	0054979 - PORT SHEPSTONE TO MTATA				
	PORT SHEPSTONE TAXI RANK TO MANDELA DRIVE ALONG N2 IZINGOLWENI- HARDING- KOKSTAD OFF LOAD MT AYLIFF, QUMBU, TSOLO, MT FREE TO UMTATA TO MADERIA STREET, AND RETURN TO PORT SHEPSTONE. OFF LOAD PADDOCK, MURCHISON, BOBOYI, MARBURG BATES DIRECT TO PORT SHEPSTONE TAXI RANK.					
12.3	2100HE11008Z1	0054980 - 4. PORT SHEPSTONE TO JOHANNESBURG.				
	PORT SHEPSTONE TAXI RANK TO RYDER STREET JOINING R102 TO HIBBERDENE TURN WINKELSPRUIT TO UMBUMBULU TO PIETERMARITZBURG TO N3 WEST JOHANNESBURG, INTO AND ALONG HARROW ROAD, ANDERSON STREET TO WANDERERS STREET TAXI RANK JOHANNESBURG AND RETURN.					

		transport Department: Transport Province of KwaZulu-Natal		GAZETTE LGKZNG28-2021-NOV REGION: ALL		
1)	Application Nun	nber: APP0134253	2)	Gazette Number: LGKZNG28-2021-NOV		
3)	ID NO. 2018/597	HLASENYUKA INVESTMENTS 062/07 MOKUHLE TAXI ASSSOCIATION (PORT SHEPS)	4)	Applicant Address: 20 PIGEON DRIVE YELLOWOOD PARK 4004		
5)	Existing Licence ID NO. 68120853	e Holder: LA MAPHUMULO 319087	6)	Existing Licence Holder Address: 20 PIGEON DRIVE YELLOWOOD DURBAN		
				4004		
7)		ion: NORMAL TRANSFER	8)	Operating Licence Number: LGKZN1002000156		
9)	Vehicle Type: M		10)	1 X 22 (SEATED) + 0 (STANDING)		
11)	Region: UGU-O	GWINI				
12.1	22067A22066010054977 - 2. PORT SHEPSTONE TO UMZINTO PORT SHEPSTONE TAXI RANK ALONG RYDER STREET JOINING R102 TO HIBBERDEN JOINING SEZELA ROAD TO UMZINTO TAXI RANK RETURN TO PORT SHEPSTONE TAXI RANK OFF LOAD FAFA, HIBBERDENE DIRECT TO PORT SHEPSTONE TAXI RANK.					
12.2	PORT SHEPSTONE TAXI RANK OFF LOAD FAFA, HIBBERDENE DIRECT TO PORT SHEPSTONE TAXI RANK. 2100HE3202US10054979 - PORT SHEPSTONE TO MTATA PORT SHEPSTONE TAXI RANK TO MANDELA DRIVE ALONG N2 IZINGOLWENI- HARDING- KOKSTAD OFF LOAD MT AYLIFF, QUMBU, TSOLO, MT FREE TO UMTATA TO MADERIA STREET, AND RETURN TO PORT SHEPSTONE. OFF LOAD PADDOCK, MURCHISON, BOBOYI, MARBURG BATES DIRECT TO PORT SHEPSTONE TAXI RANK.					

		transport Department: Transport Province of KwaZulu-Natal		GAZETTE LGKZNG28-2021-NOV REGION: ALL			
1)	Application Nun	nber: APP0134254	2)	Gazette Number: LGKZNG28-2021-NOV			
3)	ID NO. 2018/597	HLASENYUKA INVESTMENT 062/07 MOKUHLE TAXI ASSSOCIATION (PORT SHEPS)	4)	Applicant Address: 20 PEGION DRIVE YELLOWOOD DRIVE 4004			
5)	Existing Licence ID NO. 68120853	e Holder: LA MAPHUMULO 319087	6)	Existing Licence Holder Address: 20 PIGEON DRIVE YELLOWOOD DURBAN			
7)	Type of applicat	ion: NORMAL TRANSFER	8)	4004 Operating Licence Number: LGKZN1002000158			
7)	Vehicle Type: M		-,	1 X 22 (SEATED) + 0 (STANDING)			
9) 11)	Region: UGU-00		10)	TX 22 (SEATED) + 0 (STANDING)			
12.1	22067A22066O10	0054977 - 2. PORT SHEPSTONE TO UMZINTO					
	PORT SHEPSTONE TAXI RANK ALONG RYDER STREET JOINING R102 TO HIBBERDEN JOINING SEZELA ROAD TO UMZINTO TAXI RANK RETURN TO PORT SHEPSTONE TAXI RANK OFF LOAD FAFA, HIBBERDENE DIRECT TO PORT SHEPSTONE TAXI RANK.						
12.2	PORT SHEPSTO UMTATA TO MAI	PORT SHEPSTONE TAXI RANK OFF LOAD FAFA, HIBBERDENE DIRECT TO PORT SHEPSTONE TAXI RANK. 2100HE3202US10054979 - PORT SHEPSTONE TO MTATA PORT SHEPSTONE TAXI RANK TO MANDELA DRIVE ALONG N2 IZINGOLWENI- HARDING- KOKSTAD OFF LOAD MT AYLIFF, QUMBU, TSOLO, MT FREE TO UMTATA TO MADERIA STREET, AND RETURN TO PORT SHEPSTONE. OFF LOAD PADDOCK, MURCHISON, BOBOYI, MARBURG BATES DIRECT TO PORT SHEPSTONE TAXI RANK.					

		transport Department: Transport Province of KwaZulu-Natal		GAZETTE LGKZNG28-2021-NOV REGION: ALL		
1)	Application Nun	nber: APP0134270	2)	Gazette Number: LGKZNG28-2021-NOV		
3)	ID NO. 2018/597	HLASENYUKA INVESTMENTS 062/07 MOKUHLE TAXI ASSSOCIATION (PORT SHEPS)	4)	Applicant Address: 20 PEGEON DRIVE YELLOWOOD PARK DURBAN 4004		
5)	Existing Licence ID NO. 68120853	e Holder: LA MAPHUMULO 319087	6)	Existing Licence Holder Address: 20 PIGEON DRIVE YELLOWOOD DURBAN		
7)	Type of applicat	ion: NORMAL TRANSFER	8)	4004 Operating Licence Number: LGKZN1002000157		
1	Vehicle Type: M		- /	1 X 21 (SEATED) + 0 (STANDING)		
9)	Region: UGU-O		10)	TX 21 (SEATED) + 0 (STANDING)		
11) 12.1						
12.1	22067A22066O10054977 - 2. PORT SHEPSTONE TO UMZINTO PORT SHEPSTONE TAXI RANK ALONG RYDER STREET JOINING R102 TO HIBBERDEN JOINING SEZELA ROAD TO UMZINTO TAXI RANK RETURN TO PORT SHEPSTONE TAXI RANK OFF LOAD FAFA, HIBBERDENE DIRECT TO PORT SHEPSTONE TAXI RANK.					
12.2	PORT SHEPSTO UMTATA TO MAI	PORT SHEPSTONE TAXI RANK OFF LOAD FAFA, HIBBERDENE DIRECT TO PORT SHEPSTONE TAXI RANK. 2100HE3202US10054979 - PORT SHEPSTONE TO MTATA PORT SHEPSTONE TAXI RANK TO MANDELA DRIVE ALONG N2 IZINGOLWENI- HARDING- KOKSTAD OFF LOAD MT AYLIFF, QUMBU, TSOLO, MT FREE TO UMTATA TO MADERIA STREET, AND RETURN TO PORT SHEPSTONE. OFF LOAD PADDOCK, MURCHISON, BOBOYI, MARBURG BATES DIRECT TO PORT SHEPSTONE TAXI RANK.				

		transport Department: Transport Province of KwaZulu-Natal		GAZETTE LGKZNG28-2021-NOV REGION: ALL		
1)	Application Nun	nber: APP0134288	2)	Gazette Number: LGKZNG28-2021-NOV		
3)	Applicant: S HL ID NO. 65041453 Association: NY		4)	Applicant Address: P O BOX 2287 PORT SHEPSTONE		
5)	Existing Licence ID NO. NOT APP	9 Holder: NOT APPLICABLE LICABLE	6)	4240 Existing Licence Holder Address: NOT APPLICABLE		
7)	Type of applicat	ion: NEW OPERATING LICENCE	8)	Operating Licence Number: LGKZN1003000582		
9)	Vehicle Type: M	INIBUS	10)	1 X 15 (SEATED) + 0 (STANDING)		
11)	Region: UGU-O	GWINI				
12.1	22067A22067A00054999 - NYANDEZULU TO PORT SHEPSTONE NYANDEZULU TAXI RANK, MBUTHWENI, SHABENI, THINGWANA RIVER, DAFELENI STORE ROAD A442, MAPHUMULO, NKOMO, DLANGENI ESIKHALENI, NDUMENI FARM TURN OFF DIP TANK, WESELI, BHULUNGA, THAFENI KWAHLONGWA, BHEQU, BRIDGE, INSINGIZI SCHOOL D1055 BACK TO P55 PROCEED TO PORT SHEPSTONE USING PARAGRAPH 01 DIRECT AND RETURN NYANDEZULU P55 PROCEED TO PORT SHEPSTONE TURN RIGHT TO KWAMAMTOLO STORE ROAD A2408, SHIBE TO MASELE, MBELE MKHIZE, MATOTO TURN AROUND PROCEED AND JOIN P55 TO PORT SHEPSTONE TAXI RANK					
12.2	RANK. 2206F42206EZ00055000 - NYANDEZULU TO MARGATE FROM OHLANGENI (BOUNDARIES), EZIMANGWENI, MAVUNDLA SCHOOL TURN SHELEMBE FLUSNERS FARM, STAND PIPE, MSIKABA A2410, SANGWENI TAXI RANK, BETHANI SPORT GROUND, BUYANI, CROSS ROBOTS P55, FOSI, SHELLY BEACH BUS STOP, TURN RIGHT AND JOIN R620. PICK & PAY, UNION MOTORS, ST MIKES DROP OFF R620, UVONGO BUS STOP, DOUGLAS MITCHEL BIRD PARK DROP OFF, FEDERATED TIMBERS, MANABA, LUCKYS LOMAN, MIDAS, INTO MARINE DRIVE, ROAD, INTO R620, TO MARGATE TAXI.					

	Depa Trans	nsport rtment: port nce of KwaZulu-Natal		GAZETTE LGKZNG28-2021-NOV REGION: ALL		
1)	Application Number: AP	P0134289	2)	Gazette Number: LGKZNG28-2021-NOV		
3)	Applicant: SEHLASEN ID NO. 2018/597062/07 Association: ZAMOKUH	IYUKA INVESTMENTS LE TAXI ASSSOCIATION (PORT SHEPS)	4)	Applicant Address: 20PEGION DRIVE YELLOWOOD PARK DURBAN 4004		
5)	Existing Licence Holder ID NO. 6812085319087	: LA MAPHUMULO	6)	Existing Licence Holder Address: 20 PIGEON DRIVE YELLOWOOD DURBAN		
				4004		
7)	Type of application: NO	RMAL TRANSFER	8)	Operating Licence Number: LGKZN1003000012		
9)	Vehicle Type: MINIBUS		10)	1 X 15 (SEATED) + 0 (STANDING)		
11)	Region: UGU-OGWINI					
12.1	PORT SHEPSTONE ALON ROAD TO OFF LOAD ISIP TO PORT SHEPSTONE T/	HINGO, REUNION, WEMA TO BROOK STREET XXI RANK RYDER STREET.		BBERDENE, FAFA, UMKOMAAS, AMANZIMTOTI JOINING JOURNEY RN TO PORT SHEPSTONE OFFLOAD, UMTHWALUME, HIBBERDENE		
12.2	PORT SHEPSTONE TAXI	2. PORT SHEPSTONE TO UMZINTO RANK ALONG RYDER STREET JOINING R102 1 RANK OFF LOAD FAFA, HIBBERDENE DIRECT		N JOINING SEZELA ROAD TO UMZINTO TAXI RANK RETURN TO PSTONE TAXI RANK.		
12.3						
12.4						

ð		transport Department:		GAZETTE
4		Transport Province of KwaZulu-Natal		REGION: ALL
1)	Application Nur	nber: APP0134297	2)	Gazette Number: LGKZNG28-2021-NOV
3)	Applicant: BM N ID NO. 7812255 Association: M		4)	Applicant Address: PO BOX 35120 HIBBERDENE 4200
5)	Existing Licenc ID NO. 6710165	e Holder: SR MVUBU 273085	6)	Existing Licence Holder Address: P.O.BOX 35120 HIBBERDENE 4220
7)	Type of applica	tion: NORMAL TRANSFER	8)	Operating Licence Number: LGKZN1003000750
9)	Vehicle Type: N	IINIBUS	10)	1 X 15 (SEATED) + 0 (STANDING)
11)	Region: UGU-O	GWINI		
12.1	2206LS22067A1	0047684 - MTWALUME TO PORT SHEPSTONE		
	DROP AND PICH	(UP THEN TURN LEFT INTO PORT SHEPSTONE OLD LEFT TURN INTO REYNOLD STREET ALONG LEFT T	MAIN ROAD ALC	HIBBERDENE TURN LEFT INTO HIBBERDENE SPAR TAXI RANK DNG RIGHT TURN INTO BAISLY STREET RIGHT TURN INTO CONNOR DN MANDELA AVENUE ALONG RIGHT TURN INTO PORT
	-OR-			
	PORT SHEPSTO	NE TAXI RANK OR ALONG MARBURGH ROAD INTO F		TURN INTO NELSON MANDELA AVENUE ALONG RIGHT TURN INTO P AND PICK BACK INTO PORT SHEPSTONETAXI RANK.
12.2	2206LS22066V1	0047685 - MTWALUME TO UMZINTO		
	IFAFA BEACH N		ONG LEFT TURN	E STATION NO.79,LEFT TURN INTO N2 FREEWAY LEFT TURN INTO INTO PARK RYNIE UMZINTO 104 ALONG WEST OF PARK RYNIE TO K.
	-OR-			
	RIGHT INTO UM SCOTTBURGH F	ZINTO MAIN ROAD ALONG RIGHT TURN INTO UMZIN	TO TAXI RANK C AL RIGHT TURN	EFT TURN INTO ESPERANZA MAIN ROAD TO UMZINTO ALONG R RIGHT TURN INTO PARK RYNIE OLD MAIN ROAD ALONG NTO SCOTTBURGH TAXI RANK DROP OFF OR ALONG
	BACK INTO N2 F	DAD UMZINTO LEFT TURN INTO PARK RYNIE ROAD F		O N2 FREEWAY ALONG LEFT TURN INTO IFAFA BEACH 84 DROP ME 79 LEFT TURN INTO PORT SHEPSTONE OLD MAIN ROAD
	-OR-			
		UMZINTO TAXI RANK ALONG MAIN ROAD RIGHT TUP	RN INTO HIBBER	DENE OLD MAIN ROAD ALONG RIGHT TURNS MTWALUME TAXI
12.3	RANK.	0047687 - MTWALUME TO HIBBERDENE		
12.3	ALONG MTWAL			NN ROAD, RIGHT TURN INTO MTWALUME STATION 79 RIGHT TURN
12.4		/AY ALONG LEFT TURN INTO HIBBERDENE SPAR TA. 0047688 - 1.7 FROM MTWALUME TAXI RANK TO UMZI		
	ALONG ISIPOFL STORE PICK AN	I ROAD P73 ALONG LEFT TURN INTO PEAKSTONE D	395, ALONG LEF	T TURN MSWILILI D946, ALONG RETURN FROM KWAHLONGWA NTO ETSHENI D950 PICK AND DROP ALONG KWAHLONGWA
	ALONG KWAHL	O CONNOR STREET ALONG RIGHT TURN TO REYNO		ONE OLD MAIN ROAD RIGHT TURN INTO BAISLY STREET ALONG NG LEFT TURN TO PORT SHEPSTONE TAXI RANK.
	RETURN JOURN	IEY ROUTES AS ABOVE. ALL LOCAL ROUTES DROP AND	PICK UPS.	
12.5		0049099 - MTWALUME TO DURBAN METRO		
	MOORE ROAD (TO ETNA LANE A	IG THE N2, INTO M4 (ALBERT LUTHULI FREEWAY), LEFT INTO ND PROCEED TO AN APPROVED TAXI RANK AT THE CORNER OF
	STREET, RIGHT			NGATE ROAD, LEFT INTO WARWICK AVENUE, RIGHT INTO ALICE UTHULI FREEWAY) ALONG THE M4, INTO THE M2 AND PROCEED

		transport Department: Transport Province of KwaZulu-Natal	GAZETTE LGKZNG28-2021-NOV REGION: ALL
12.6	22064C2100HE0	0049100 - MTWALUME TO PORT SHEPSTONE	
	RANK (DROP AN INTO REYNOLD OR ALONG MAIN RC OR ALONG MARBUI RETURN JOURN ALONG NELSON AND INTO ISIPC OR	ND PICK UP) LEFT INTO PORT SHEPSTONE OLD STREET, LEFT INTO NELSON MANDELA AVENI DAD, RIGHT INTO ANGLICAN CHURCH ROAD, L RGH ROAD INTO INDUSTRIAL AREA, DROP AND NEY I MANDELA AVENUE RIGHT INTO REYNOLD ST IFU OLD MAIN ROAD TO UMZUMBE MAGESTER	MAIN ROAD (PORT SHEPSTONE AND HIBBERDENE) LEFT INTO HIBBERDENE SPAR TAXI MAIN ROAD, TURN RIGHT INTO BAISLY STREET, RIGHT INTO CONNOR STREET, LEFT JE, RIGHT INTO PORT SHEPSTONE TAXI RANK. EFT INTO NELSON MANDELA AVENUE, RIGHT INTO PORT SHEPSTONE TAXI RANK. D PICK AND RETURN INTO PORT SHEPSTONE TAXI RANK ALONG THE SAME ROUTE. REET, LEFT INTO ACKEN STREET LEFT INTO DURBAN OLD MAIN ROAD TO HIBBERDENE IAL DISTRICT COURT AT TURTON INTO MTWALUME TAXI RANK. RANK, DROP AND PICK UP, AND RETURN TO MTWALUME TAXI RANK.
	FROM MTWALU	, LEFT INTO CONNOR STREET ALONG RIGHT I	AUTHORITY ROAD, RIGHT INTO PORT SHEPSTONE OLD MAIN ROAD, RIGHT INTO NTO REYNOLD STREET INTO PORT SHEPSTONE TAXI RANK AND RETURN ALONG SAME
12.7	FROM MTWALU INTO IFAFA BEA ALONG R104 WI OR FROM MTWALU UMZINTO MAIN OR RIGHT INTO PAI PROCEED ALOP RETURN JOURN ALONG MAIN RC INTO N2 FREEW	CH, NO R84 (DROP AND PICK UP) AND RETUR EST, RIGHT INTO UMZINTO AND PROCEED TO ME TAXI RANK LEFT INTO AND ALONG UMZINT ROAD AND PROCEED RIGHT INTO UMZINTO T/ RK RYNIE OLD MAIN ROAD AND PROCEED TO IG THE SAME ROUTE TO UMZINTO. IEY: JAD, R104 FROM UMZINTO, LEFT INTO PARK R	O OLD MAIN ROAD, LEFT INTO ESPERANZA MAIN ROAD TO UMZINTO, RIGHT INTO XXI RANK. SCOTTBURGH HOSPITAL, RIGHT TURN INTO SCOTTBURGH TAXI RANK, DROP OFF, AND YNIE ROAD RIGHT INTO N2 FREEWAY, LEFT INTO IFAFA BEACH, R84 DROP AND RETURN MTWALUME WEST SIDE OF MTWALUME R79 LEFT INTO PORT SHESPTONE OLD MAIN
	OR FROM UMZINTC	TAXI RANK ALONG MAIN ROAD RIGHT TURN I	NTO HIBBERDENE OLD MAIN RIGHT INTO MTWALUME TAXI RANK.

2		transport Department: Transport Province of KwaZulu-Natal		GAZETTE LGKZNG28-2021-NOV REGION: ALL
1)	Application Nun	nber: APP0134125	2)	Gazette Number: LGKZNG28-2021-NOV
3)	Applicant: SE M ID NO. 58101756 Association: NC	602082	4)	Applicant Address: PO BOX 3644 SUNDUMBILI 4491
5)	Existing Licence ID NO. NOT APP	e Holder: NOT APPLICABLE PLICABLE	6)	Existing Licence Holder Address: NOT APPLICABLE
7)	Type of applicat	ion: NEW OPERATING LICENCE	8)	Operating Licence Number: NOTAVAILABLE
9)	Vehicle Type: M	INIBUS	10)	1 X 13 (SEATED) + 0 (STANDING)
11)	Region: ETHEK	WENI AND ILEMBE		
12.1	A1136 DARK CIT FROM 5H30 AT / PROCEED SUNL INEMBE ROAD P PICK UP THREE CHILDREN AND CHILDREN, FRO JOIN BUMBANAN JOIN MAFUNDA NKONJANK ROA PROCEED TO JO UP TWO (2) CHII TV MAPHUMUL TO STANGER H HTHE ROBOT TUF TURN RIGHT TO JOIN CHIEF ALB PROCEED AT TH TO STANGER AS THE GATE OF M ALBERT LUTHUI MAPHUMULO RC OFF LOAD ALL F FROM STANGER SE AND PROCEED	DUMBILI POLICE STATION JOIN NKONJANE ROAD A ROCEED AND PASS MATHONSI TRADITIONAL COU (3) CHILDREN. FROM TSHANA SECONDARY SCHO TURN LEFT TO JOINED PHUMULA ROAD AND PROC M MKHALIPHI CAR WASH AND SHISANYAMA PROC NI ROAD TURN LEFT PROCEED TO MASEKO'S TUCK ROAD PROCEED TO GCALEKA COMPLEX CENTRE D SHORTLY TURN RIGHT JOIN THOKOZA ROAD PR DIN P459 ROAD PROCEED STRAIGHT TO ROBOT JC DREN AND PROCEED SHORTLY TURN LEFT JOIN I O ROAD PROCEED SHORTLY TURN LEFT JOIN GH SCHOOL AND OFF LOAD THREE (3) CHILDREN, NL LEFT JOIN CHIEF ALBERT LUTHULI STREET AND STANGER SOUTH SECONDARY SCHOOL AND OFF LERT LUTHULI AND TURN RIGHT AT THE ROBOT CR ERT LUTHULI AND TURN RIGHT AT THE ROBOT CR ERT LUTHULI AND TURN RIGHT AND PROCCE J. SITEET AT THE ROBOT TURN RIGHT AND PROC L. SULTAN SECONDARY SCHOOL AND OFF LOAD J STREET AT THE ROBOT TURN RIGHT AND PROCC JOAD PROCEED STRAIGHT AND TURN LEFT TO JOIN I'VE (5) CHILDREN AND WAIT FOR THEM UNTIL STA K MANOR SECONDARY SCHOOL PICK UP THREE (3) CHILDREN X MANOR SECONDARY SCHOOL RURN LEFT JO JOIN	IND TURN LEFT PP INCIL PROCEED A OL RETURN AND I CEED DOWN TO M EED TO KHAYALE KSHOP PICK UP T PICK UP TWO (2) SOCEED TO SIBUS DIN P259 ROAD TU R102 ROAD AND T M ROAD TURN LE FROM STANGER D PROCEED STRA LOAD TWO (2) CH IOSS GOOLAM ST ID PROCEED AT THO SSC OCLAM ST ID PROCEED AT THO SCHOL SCHOL ROAD / NGER MANOR SE AME ROUTE TO IND ROLED T	BUSISIWE HALL JOINED THOKOZA ROAD AND TURN LEFT ROCEED TO JOIN MAFUNDA ROAD PROCEED TURN LEFT JOIN ND TURN RIGHT PROCEED TO TSHANA SECONDARY SCHOOL PROCEED TO UDUMO SECONDARY SCHOOL PICK UP FOUR (4) KHALIPHI CAR WASH AND SHISANYAMA PICK UP TWO (2) IMFUNDO PRIMARY SCHOOL PICK UP ONE (1) CHILD PROCEED TO WO (2) CHILDREN FROM MASEKO'S TUCKSHOP PROCEED AND CHILDREN, FROM GCALEKA COMPLEX CENTRE TURN LEFT JOIN SISIWE HALL PICK UP ONE (1) CHILD FROM SIBUSISIWE HALL PICK UP ONE (1) CHILD FROM SIBUSISIWE HALL RIN LEFT TO JOIN P415 PROCEED TO TOTAL FUEL STATION PICK TURN RIGHT PROCEED STRAIGHT TO STANGER CROSS ROBOT AT FT TO JOIN THEUNISSEN ROAD PROCEED SHORTLY TURN LEFT HIGH SCHOOL RETURN TURN RIGHT TO JOIN HALCOMB STREET AND ILIDREN, FROM STANGER SOUTH SECONDARY SCHOOL TURN TO REET PROCEED AT THE ROBOT CROSS KING SHAKA STREET AND THE ROBOT TURN LEFT TO JOIN NALCOMB STREET AND N, FROM ML. SULTAN SECONDARY SCHOOL RETURN TO CHIEF DO TO JOIN VICTORY ROAD AND TURN LEFT IMMEDIATELY STOP AT N, FROM ML. SULTAN SECONDARY SCHOOL RETURN TO CHIEF OND ROBOT TURN A FROBOT AND PROCEED TO JOIN R74 AND PROCEED SHORTLY TURN RIGHT TO STANGER MANOR AND ECONDARY SCHOOL CLOSES. ONVEY SCHOLARS TO STANGER MANOR SECONDARY AND BACK TO ML. SULTAN SECONDARY SCHOOL PICK UP THREE REN AND PROCEED TO STANGER HIGH SCHOOL PICK UP THREE

		transport Department: Transport Province of KwaZulu-Natal		GAZETTE LGKZNG28-2021-NOV REGION: ALL
1)	Application Nun	nber: APP0134081	2)	Gazette Number: LGKZNG28-2021-NOV
3)	Applicant: FT M. ID NO. 69090504 Association: TU		4)	Applicant Address: PO BOX 229 TUGELA FERRY KWAZULU-NATAL
5)	Existing Licence ID NO. NOT APP	9 Holder: NOT APPLICABLE LICABLE	6)	3010 Existing Licence Holder Address: NOT APPLICABLE
7)	Type of applicat	ion: NEW OPERATING LICENCE	8)	Operating Licence Number: NOTAVAILABLE
9)	Vehicle Type: M	INIBUS	10)	1 X 15 (SEATED) + 0 (STANDING)
11)	Region: UMZINY	ΆΤΗΙ		
12.1	FROM APPROVE	052777 - TUGELA FERRY TO PIETERMARITZBURG 2D TAXI RANK IN TUGELA FERRY INTO R33 PASS 1 JURG TAXI RANK, RETURN ALONG FORWARD ROI	GREYTOWN, PASS	NEW HANOVER INTO OLD GREYTOWN ROAD INTO
12.2	FROM APPROVE			ASTLE PASS VOLKSRUST, STANDERTON PASS BALFOUR INTO IND RETURN ALONG THE FORWARD ROUTE IN RESERVE.
12.3		2052780 - TUGELA FERRY TO GREYTOWN ED TAXI RANK IN TUGELA FERRY INTO R33 ROADS	S, PASS KEATES DI	RIFT - INTO GREYTOWN TAXI RANK RETURN ALONG THE SAME
12.4	FROM APPROVE			NEW HANOVER INTO OLD GREYTOWN ROAD INTO N3 DROP OFF IND LOAD PASSENGERS, RETURN ALONG THE FORWARD ROUTE
12.5	R33 TO WILSON	50 - FROM TUGELA FERRY TAXI TURN RIGHT INTO STREET R68, TURN LEFT INTO SMITH STREET PF OAD AND RETURN ALONG THE SAME ROUTE.		MEROY, PASS POMEROY VIA R33 TO HELPMEKAAR, CARRY ON EE TAXI RANK.

		transport Department: Transport Province of KwaZulu-Natal		GAZETTE LGKZNG28-2021-NOV REGION: ALL
1)	Application Nur	nber: APP0134085	2)	Gazette Number: LGKZNG28-2021-NOV
3)	Applicant: NM N ID NO. 68082817 Association: TU		4)	Applicant Address: P.O BOX 175 POMEROY 3020
5)	Existing Licence ID NO. NOT APP	e Holder: NOT APPLICABLE PLICABLE	6)	Existing Licence Holder Address: NOT APPLICABLE
7)	Type of applicat	tion: NEW OPERATING LICENCE	8)	Operating Licence Number: NOTAVAILABLE
9)	Vehicle Type: M	INIBUS	10)	1 X 15 (SEATED) + 0 (STANDING)
11)	Region: UMZIN	/ATHI		
12.1	FROM APPROVE	0052777 - TUGELA FERRY TO PIETERMARITZBURG ED TAXI RANK IN TUGELA FERRY INTO R33 PASS (3URG TAXI RANK, RETURN ALONG FORWARD ROL	GREYTOWN, PASS	NEW HANOVER INTO OLD GREYTOWN ROAD INTO
12.2	FROM APPROVE			STLE PASS VOLKSRUST, STANDERTON PASS BALFOUR INTO ND RETURN ALONG THE FORWARD ROUTE IN RESERVE.
12.3		0052780 - TUGELA FERRY TO GREYTOWN ED TAXI RANK IN TUGELA FERRY INTO R33 ROADS	S, PASS KEATES DI	RIFT - INTO GREYTOWN TAXI RANK RETURN ALONG THE SAME
12.4	FROM APPROVE			NEW HANOVER INTO OLD GREYTOWN ROAD INTO N3 DROP OFF IND LOAD PASSENGERS, RETURN ALONG THE FORWARD ROUTE
12.5		50 - FROM TUGELA FERRY TAXI TURN RIGHT INTO STREET R68, TURN LEFT INTO SMITH STREET PR		/EROY, PASS POMEROY VIA R33 TO HELPMEKAAR, CARRY ON E TAXI RANK.
	OFFLOAD AND L	OAD AND RETURN ALONG THE SAME ROUTE.		

		transport Department: Transport Province of KwaZulu-Natal		GAZETTE LGKZNG28-2021-NOV REGION: ALL
1)	Application Nun	nber: APP0134088	2)	Gazette Number: LGKZNG28-2021-NOV
3)	Applicant: BE C ID NO. 68052003 Association: TU		4)	Applicant Address: PO BOX 34 TUGELA FERRY KWAZULU- NATAL
5)	Existing Licence ID NO. NOT APP	e Holder: NOT APPLICABLE LICABLE	6)	3010 Existing Licence Holder Address: NOT APPLICABLE
7)		ion: NEW OPERATING LICENCE	8)	Operating Licence Number: NOTAVAILABLE
9)	Vehicle Type: M		10)	1 X 15 (SEATED) + 0 (STANDING)
11)	Region: UMZINY	Ϋ́ATHI		
12.1	FROM APPROVE	1052777 - TUGELA FERRY TO PIETERMARITZBURG ED TAXI RANK IN TUGELA FERRY INTO R33 PASS G FURG TAXI RANK, RETURN ALONG FORWARD ROU		NEW HANOVER INTO OLD GREYTOWN ROAD INTO
12.2	FROM APPROVE			STLE PASS VOLKSRUST, STANDERTON PASS BALFOUR INTO ND RETURN ALONG THE FORWARD ROUTE IN RESERVE.
12.3		0052780 - TUGELA FERRY TO GREYTOWN ED TAXI RANK IN TUGELA FERRY INTO R33 ROADS,	, PASS KEATES DF	RIFT - INTO GREYTOWN TAXI RANK RETURN ALONG THE SAME
12.4		0052781 - TUGELA FERRY TO POMEROY ED TAXI RANK IN TUGELA FERRY INTO R33 AND PR	OCEED TO POME	ROY TAXI RANK, RETURN ALONG THE SAME ROUTE.
12.5	FROM APPROVE			NEW HANOVER INTO OLD GREYTOWN ROAD INTO N3 DROP OFF ND LOAD PASSENGERS, RETURN ALONG THE FORWARD ROUTE
12.6	R33 TO WILSON	50 - FROM TUGELA FERRY TAXI TURN RIGHT INTO STREET R68, TURN LEFT INTO SMITH STREET PRO OAD AND RETURN ALONG THE SAME ROUTE.		IEROY, PASS POMEROY VIA R33 TO HELPMEKAAR, CARRY ON E TAXI RANK.

		transport Department: Transport Province of KwaZulu-Natal		GAZETTE LGKZNG28-2021-NOV REGION: ALL
1)	Application Nun	nber: APP0134089	2)	Gazette Number: LGKZNG28-2021-NOV
3)	Applicant: BB M ID NO. 69091057 Association: TU		4)	Applicant Address: P BAG X516 TUGELA FERRY 3010
5)	Existing Licence ID NO. 53120207	e Holder: NS MALEMBE '18080	6)	Existing Licence Holder Address: P.O BOX 139 TUGELA FERRY KWAZULU-NATAL 3010
7)	Type of applicat	ion: NORMAL TRANSFER	8)	Operating Licence Number: LGKZN0203000091
9)	Vehicle Type: M		10)	1 X 14 (SEATED) + 0 (STANDING)
11)	Region: UMZINY	ΆΤΗΙ		
12.1	FROM APPROVE	052777 - TUGELA FERRY TO PIETERMARITZBURG ED TAXI RANK IN TUGELA FERRY INTO R33 PASS GI SURG TAXI RANK, RETURN ALONG FORWARD ROUT		NEW HANOVER INTO OLD GREYTOWN ROAD INTO
12.2	2202DH2202C710052780 - TUGELA FERRY TO GREYTOWN FROM APPROVED TAXI RANK IN TUGELA FERRY INTO R33 ROADS, PASS KEATES DRIFT - INTO GREYTOWN TAXI RANK RETURN ALONG THE SAME ROUTE.			
12.3		0052781 - TUGELA FERRY TO POMEROY ED TAXI RANK IN TUGELA FERRY INTO R33 AND PRI	OCEED TO POME	ROY TAXI RANK, RETURN ALONG THE SAME ROUTE.
12.4	FROM APPROVE			NEW HANOVER INTO OLD GREYTOWN ROAD INTO N3 DROP OFF IND LOAD PASSENGERS, RETURN ALONG THE FORWARD ROUTE
12.5	FROM APPROVE			ASTLE PASS VOLKSRUST, STANDERTON PASS BALFOUR INTO IND RETURN ALONG THE FORWARD ROUTE IN RESERVE.
12.6	STATION, CARR		ROBOTS, TURN L	/ R33 PASS CWAKA, PASS POMEROY, PASS HELPMEKAAR POLICE EFT INTO WILSON STREET, TURN WITH VICTORIA STREET, THEN ITH PASSENGERS USING THE SAME ROUTE.
12.7				OSPITAL, PASS NGIDI PICK UP AND DROP OFF PASS CWAKA THEN /ENI AND RETURN WITH THE PASSENGERS USING THE SAME
12.8	MBANGWENI, OF WITH RETIEF, TU	PHATE, OPHATE, THEN TURN LEFT WITH P73 TO R7	74, THEN TURN R	A-KOPI, THEN KWAKOPI TURN RIGHT WITH P128 PASS IGHT WITH R74 STRAIGHT TO RETIEF STREET, THEN TURN LEFT TREET TO WEENEN TAXI RANK DROP OFF AND RETURN BACK
12.9				/ R33, TURN RIGHT INTO P1272 PASS SIVIVANENI PICK AND DROP, NI DROP OFF AND PICK UP AND RETURN USING THE SAME ROUTE
12.10	PASS KWANXAN		RN LEFT INTO P1	/ R33 TO KWAKOPI TILL D1267, THEN TURN RIGHT INTO D1267 61 STRAIGHT TO R74 THEN TURN WITH R74, THEN TURN RIGHT ERS USING THE SAME ROUTE.
12.11		ASS GUNJANA UP TO MLILWENI AREA OF MZWENI		IOSPITAL TO NGIDI, THEN TURN WITH D1363 PASS STHUBENI PICK PICK UP AND RETURN BACK USING THE SAME ROUTE UP TO

		transport Department: Transport Province of KwaZulu-Natal		GAZETTE LGKZNG28-2021-NOV REGION: ALL
1)	Application Nur	nber: APP0134061	2)	Gazette Number: LGKZNG28-2021-NOV
3)	Applicant: PGL ID NO. 70032858 Association: NC	381089	4)	Applicant Address: 2617 7TH AVENUE BHEKUZULU 3100
5)	Existing Licence ID NO. NOT APF	e Holder: NOT APPLICABLE PLICABLE	6)	Existing Licence Holder Address: NOT APPLICABLE
7)	Type of applicat	tion: NEW OPERATING LICENCE	8)	Operating Licence Number: NOTAVAILABLE
9)	Vehicle Type: M	INIBUS	10)	1 X 13 (SEATED) + 0 (STANDING)
11)	Region: UTHUK	ELA		
12.1	2617-7TH AVENI STARTING POIN AND TURN LEFT ROAD AND PICK PICK UP 3 CHILL TO THE MAIN ST RIGHT ONTO RE STREET TO DRC STREET TO DRC STREET, CONTI THE SAME STRE HOME, TURN AF SCHOOL. THEN STOP, THEN TU STREET, PROCE AFRIKANER STT TO TURN LEFT (PROCEED TO TI SCHOOL.	CONTO R69 TO HLOBANE, THEN TURN LEFT ON R (UP 2 CHILDREN FROM MSOMI HOME, CONTINUE SREN KWANDABA, TURN AROUND AND PROCEED IREET AT HOUSE NO.4530 PICK UP 2 CHILDREN, 1 99 HEADING TO VRYHEID TOWN, AT THE ROBOTS PO FF CHILDREN AT BHEKUZULU PRIMARY SCH NUE ON THEN LEFT TO STRETCH CRESCENT ANU EUN THEN LIT TON TO R34 MELMOTH ROX ROUND AND TURN RIGHT ON R34, THEN TURN LEFT TURN AROUND BACK TO R34 TURN LEFT ON EA RU LEFT ON TO LANDROST STREET AND DROP O SED TO HOUSE NO.54 AND PICK UP 1 CHILD, THEN REET NO.9 AND PICK UP 1 CHILD, THEN TURN STRET, PROCEED UNTIL I REACH	4, VRYHEID TURN LI 33 ROAD, TRAVEL ON THE SAME RO. TO TURN LEFT TO JOI FURN AROUND ANE TURN LEFT TO JOI OOL AND THEN AT D ROP OFF CHILD AD, PROCEED TO T TT TO LAKESIDE P, TS TREET STRAIG FF CHILDREN AT C N TURN LEFT ONTO N TORTO ANDERSO WEST STREET AN TO HLABANGANI S	LEFT INTO GAMA STREET AND THEM PROCEED TO T-JUNCTION FOR 3KMS AND TURN RIGHT TO EMAKHWATHENI AREA, JOIN MAIN AD TO PICK UP 2 CHILDREN KWAMPUNGOSE, TURN RIGHT AND NEJOIN R33 ROAD, TURN LEFT TO SASKO AREA THEN RIGHT ON D LEAVING SASKO AREA, TURN RIGHT ON TO R33 AND THEN N STRETCH CRESCENT AND THEN LEFT TO JOIN HLABANGANI HLUMA INTERMEDIATE SCHOOL, TURN AROUND TO HLABANGANI REN AT AMAKHWATHA PRIMARY SCHOOL, THEN CONTINUE ON URN LEFT ON TO D579 AND PICK UP 4 CHILDREN KWADLAMINI ARK AND DROP OFF CHILDREN AT LAKESIDE PARK PRIMARY HT UP TO SOUTH STREET, TURN LEFT AND PROCEED TO 4 PHASE CAREBEAR, CONTINUE ON THE SAME ROAD DOWN TO CHURCH D EDWARD STREET AND PROCEED TO TURN LEFT ONTO N STEET HOUSE NO.75 AND PICK UP ONE CHILD, THEN PROCEED D STURN LEFT THEN CONTINUE ON TURN LEFT ON SOUTH STREET, N STEET HOUSE NO.75 AND PICK UP ONE CHILD, THEN PROCEED D TURN LEFT THEN CONTINUE TO TURN LEFT ON SOUTH STREET, TRREET AND DROP OFF CHILDREN AT BHEKUZULU PRIMARY

		transport Department: Transport Province of KwaZulu-Natal		GAZETTE LGKZNG28-2021-NOV REGION: ALL
1)	Application Nun	nber: APP0134063	2)	Gazette Number: LGKZNG28-2021-NOV
3)	Applicant: MS M ID NO. 50042256 Association: NC	373083	4)	Applicant Address: P.O BOX 1809 VRYHEID 3100
5)	Existing Licence ID NO. NOT APF	e Holder: NOT APPLICABLE LICABLE	6)	Existing Licence Holder Address: NOT APPLICABLE
7)	Type of applicat	ion: NEW OPERATING LICENCE	8)	Operating Licence Number: NOTAVAILABLE
9)	Vehicle Type: M	INIBUS	10)	1 X 12 (SEATED) + 0 (STANDING)
11)	Region: UTHUK	ELA		
12.1	1248 MAKHAND/ STARTING POIN NO.939 AND TU TO EMADOSHIN CHILDREN, CON NO.5520 AND PI THEN CONTINUI SCHOOL THEN (AROUND AND TI LADYBIRD PRE-	IN AROUND AND REACH THE STOP STREET, TURN RIGHT I AMADALA AND TURN LEFT AT THE STOP STREET THEN TINUE ON THAT ROAD THEN TURN LEFT AGAIN THEN PR CX UP 1 CHILD ON THE SAME ROAD HOUSE NO.5556 PICK E ONTO HLABANGANE STREET TO DROP OFF CHILDREN CONTINUE TO TURN LEFT TO STRETCH CRESCENT AND D	I, VRYHEID T INTO KHA RIGHT AT OCEED TC (UP 1 CHII AT HLUMA DROP OFF D THEN TU	TURN LEFT INTO NTUSI STREET AND PICK UP 2 CHILDREN FROM NYI STREET, HOUSE NO.1499 PICK UP 1 LEARNER, DRIVE DOWN THE NEXT STREET AT HOUSE NO.4821, 4826, 4831, PICK UP 3 HOUSE NO.5193 PICK UP 1 CHILD THEN TURN RIGHT TO HOUSE LD THEN TURN LEFT TO HOUSE NO.5331 AND PICK UP 3 CHILDREN INTERMEDIATE SCHOOOL, THEN AT BHEKEZULU PRIMARY CHILDREN AT AMAKHWATHA PRIMARY SCHOOL, THEN TURN RN LEFT ONTO REPUBLIEK STREET AND DROP OFF CHILDREN AT

		transport Department: Transport Province of KwaZulu-Natal		GAZETTE LGKZNG28-2021-NOV REGION: ALL
1)	Application Num	ber: APP0134065	2)	Gazette Number: LGKZNG28-2021-NOV
3)	Applicant: TK ZI ID NO. 74090452 Association: NO	89085	4)	Applicant Address: ESHOBA AREA VRYHEID 3145
5)	Existing Licence ID NO. NOT APP	Holder: NOT APPLICABLE LICABLE	6)	Existing Licence Holder Address: NOT APPLICABLE
7)	Type of applicati	on: NEW OPERATING LICENCE	8)	Operating Licence Number: NOTAVAILABLE
9)	Vehicle Type: MI	NIBUS	10)	1 X 15 (SEATED) + 0 (STANDING)
11)	Region: UTHUKE	ELA		
12.1	KZPRERC2848578 - SCHOLARS AND THEIR PERSONAL EFFECTS: ZIKALALA HOME, ESHOBA AREA, VRYHEID TO HLUMA PRIMARY SCHOOL STARTING POINT: ZIKALALA HOME, ESHOBA AREA, VRYHEID TURI LEFT ON TO THE SMALL ROAD, THEN PICK UP 3 CHILDREN FROM MBATHA HOME, STARTING POINT: ZIKALALA HOME, ESHOBA AREA, VRYHEID TURI LEFT ON TO THE SMALL ROAD, THEN PICK UP 3 CHILDREN FROM MBATHA HOME, PROCEED ON THE SAME ROAD AND PICK UP 2 CHILDREN FROM KHUMALO HOME TURN LEFT THEN PROCEED TO PICK UP 3 CHILDREN FROM SITHOLE HOME THEN TURN AROUND TO TURN LEFT AND THEN PROCEED TO MATHENJWA HOME AND PICK UP 2 CHILDREN THEN PROCEED TO MALINGA HOME AND PICK UP 1 CHILD THEN TURN RIGHT ON TO THE R33 ROAD TO VRYHEID AND TURN RIGHT TO PICK UP 2 CHILDREN FROM NHLEKO HOME THEN TURN AROUND AND TURN LEFT TO R33 PROCEED UNTIL AT THE ROBOTS, TURN LEFT TO STRETCH CRESCENT, THEN PROCEED TO DROP OFF CHILDREN AT AMAKHWATHA PRIMARY SCHOOL THEN TURN LEFT TO HLABANGANE STREET THEN PROCEED TO BHEKUZULU PRIMARY SCHOOL AND DROP OFF CHILDREN, THEN PROCEED TO HLUMA PRIMARY SCHOOL AND DROP OFF CHILDREN. IN THE AFTERNOON USE THE SAME ROUTE TO PICK UP CHILDREN FROM SCHOOL AND DROP THEM OFF AT HOME.			

	transport Department: Transport Province of KwaZulu-	Natal	GAZETTE LGKZNG28-2021-NOV REGION: ALL
1)	Application Number: APP0134156	2)	Gazette Number: LGKZNG28-2021-NOV
3)	Applicant: LA HLONGWANE ID NO. 5811030645084 Association: BERGVILLE TAXI ASSOCIATIO	4)	Applicant Address: P.O BOX 397 BERGVILLE 3350
5)	Existing Licence Holder: MJ HLONGWANE ID NO. 5502025770082	6)	Existing Licence Holder Address: PO BOX 397 BERGVILLE KWA ZULU NATAL KWA-ZULU NATAL 3350
7)	Type of application: DECEASED TRANSFER LICENCE	AND NEW OPERATING 8)	Operating Licence Number: LKNKZN0126041
9)	Vehicle Type: MINIBUS	10)	1 X 13 (SEATED) + 0 (STANDING)
11)	Region: UTHUKELA		
12.1	2202ER2202ER00047773 - STULWANE - BERGVIL FROM STULWANE TAXI RANK STRAIGHT WITH I TURN LEFT TO BERGVILLE TAXI RANK AND RET	01355, TURN RIGHT TO P394, TURN	LEFT TO P10-2, TURN TO P11-1, TURN RIGHT TO WEST STREET,

		transport Department: Transport Province of KwaZulu-Natal		GAZETTE LGKZNG28-2021-NOV REGION: ALL
1)	Application Nur	nber: APP0134195	2)	Gazette Number: LGKZNG28-2021-NOV
3)	Applicant: MN E ID NO. 62052456 Association: NC	638084	4)	Applicant Address: PO BOX 436 NQUTHU KWAZULU-NATAL
5)	Existing Licence ID NO. NOT APF	e Holder: NOT APPLICABLE PLICABLE	6)	3135 Existing Licence Holder Address: NOT APPLICABLE
7)	Type of applicat	ion: NEW OPERATING LICENCE	8)	Operating Licence Number: NOTAVAILABLE
9)	Vehicle Type: M		10)	1 X 15 (SEATED) + 0 (STANDING)
11)	Region: UTHUK	ELA		
12.1	PATSOANA ARE STARTING FROI TO KWACISHEN IN TWO KILOME SCHOLARS AND THE SCHOOL Y/	GAFA GRAVEL ROAD DRIVING STRAIGHT UNTIL I TURN R TRES I PICK UP 3 SCHOLARS STANDING TOGETHER AND I TRAVELLING TO GO STRAIGHT TO HLUBI HIGH SCHOOL RD AND WAIT FOR SCHOOL OUT.	IGHT TO D PASS THR WHERE TH	OUT BY JOINING D1297 ROAD IN HALF A KILOMETRE TURN LEFT UBATONI AREA TO PICK UP 5 SCHOLARS AND DRIVING STRAIGHT OUGH WITH THE SAME AREA DABATONI I PICKED UP 07 TE VEHICLE DROP OFF THE SCHOLARS AND VEHICLE PARK INSIDE 'HE FORWARD ROUTES TO DROP THE SCHOLARS WHERE THEY

		transport Department: Transport Province of KwaZulu-Natal		GAZETTE LGKZNG28-2021-NOV REGION: ALL
1)	Application Nur	nber: APP0134228	2)	Gazette Number: LGKZNG28-2021-NOV
3)	Applicant: NP M ID NO. 90090610 Association: M		4)	Applicant Address: P.O BOX 34341 HIBBERDENE 4220
5)	Existing Licenc ID NO. 87022656	e Holder: SP SENGANE 644081	6)	Existing Licence Holder Address: PO BOX 34341 HIBBERDENE 4220
7)	Type of applicat	tion: NORMAL TRANSFER	8)	Operating Licence Number: LGKZN1003001651
9)	Vehicle Type: M	IINIBUS	10)	1 X 15 (SEATED) + 0 (STANDING)
11)	Region: UGU-O	GWINI		
12.1	2206LS22067A1	0047684 - MTWALUME TO PORT SHEPSTONE		
	DROP AND PICH STREET ALONG SHEPSTONE TA	(UP THEN TURN LEFT INTO PORT SHEPSTONE OLD LEFT TURN INTO REYNOLD STREET ALONG LEFT T	MAIN ROAD ALC	HIBBERDENE TURN LEFT INTO HIBBERDENE SPAR TAXI RANK DNG RIGHT TURN INTO BAISLY STREET RIGHT TURN INTO CONNOF ON MANDELA AVENUE ALONG RIGHT TURN INTO PORT
	-OR-			
	ALONG OLD MA PORT SHEPSTO	IN ROAD, RIGHT TURN INTO ANGLICAN CHURCH RC INE TAXI RANK OR ALONG MARBURGH ROAD INTO I	AD ALONG LEFT	TURN INTO NELSON MANDELA AVENUE ALONG RIGHT TURN INTO PAND PICK BACK INTO PORT SHEPSTONETAXI RANK.
2.2	2206LS22066V1	0047685 - MTWALUME TO UMZINTO		
	IFAFA BEACH N		ONG LEFT TURN	E STATION NO.79,LEFT TURN INTO N2 FREEWAY LEFT TURN INTO INTO PARK RYNIE UMZINTO 104 ALONG WEST OF PARK RYNIE TO IK.
	-OR-			
	RIGHT INTO UM SCOTTBURGH H	ZINTO MAIN ROAD ALONG RIGHT TURN INTO UMZIN	ITO TAXI RANK (AL RIGHT TURN	LEFT TURN INTO ESPERANZA MAIN ROAD TO UMZINTO ALONG NR RIGHT TURN INTO PARK RYNIE OLD MAIN ROAD ALONG INTO SCOTTBURGH TAXI RANK DROP OFF OR ALONG
	BACK INTO N2 F	DAD UMZINTO LEFT TURN INTO PARK RYNIE ROAD F		O N2 FREEWAY ALONG LEFT TURN INTO IFAFA BEACH 84 DROP IME 79 LEFT TURN INTO PORT SHEPSTONE OLD MAIN ROAD
	-OR-			
		UMZINTO TAXI RANK ALONG MAIN ROAD RIGHT TUP	RN INTO HIBBER	DENE OLD MAIN ROAD ALONG RIGHT TURNS MTWALUME TAXI
	RANK.			
2.3		0047687 - MTWALUME TO HIBBERDENE		
	ALONG MTWAL	JME TAXI RANK TO HIBBERDENE LEFT TURN INTO L /AY ALONG LEFT TURN INTO HIBBERDENE SPAR TA	JMZINTO OLD M/ XI RANK.	AIN ROAD, RIGHT TURN INTO MTWALUME STATION 79 RIGHT TURN
2.4	22064C22063U0	0047688 - 1.7 FROM MTWALUME TAXI RANK TO UMZ	UMBE	
	STORE PICK AN	I ROAD P73 ALONG LEFT TURN INTO PEAKSTONE DI D DROP BACK TO MORRISONS CLINIC TAXI RANK D RITY TO HIBBERDENE.	895, ALONG LEF 949 LEFT TURN	T TURN MSWILILI D946, ALONG RETURN FROM KWAHLONGWA INTO ETSHENI D950 PICK AND DROP ALONG KWAHLONGWA
	ALONG KWAHLO	O CONNOR STREET ALONG RIGHT TURN TO REYNO		ONE OLD MAIN ROAD RIGHT TURN INTO BAISLY STREET ALONG NG LEFT TURN TO PORT SHEPSTONE TAXI RANK.
	RETURN JOURN USE THE SAME	IEY ROUTES AS ABOVE. ALL LOCAL ROUTES DROP AND	PICK UPS.	
2.5		0049099 - MTWALUME TO DURBAN METRO		
	MOORE ROAD O		TO ETNA LANE A	NG THE N2, INTO M4 (ALBERT LUTHULI FREEWAY), LEFT INTO IND PROCEED TO AN APPROVED TAXI RANK AT THE CORNER OF
	STREET, RIGHT			NGATE ROAD, LEFT INTO WARWICK AVENUE, RIGHT INTO ALICE UTHULI FREEWAY) ALONG THE M4, INTO THE M2 AND PROCEED

		transport Department: Transport Province of KwaZulu-Nata	GAZETTE LGKZNG28-2021-NOV REGION: ALL
12.6	22064C2100HE0	0049100 - MTWALUME TO PORT SHEF	STONE
	RANK (DROP AN INTO REYNOLD OR ALONG MAIN RC OR	D PICK UP) LÉFT INTO PORT SHEPST STREET, LEFT INTO NELSON MANDE NAD, RIGHT INTO ANGLICAN CHURCH	TO OLD MAIN ROAD (PORT SHEPSTONE AND HIBBERDENE) LEFT INTO HIBBERDENE SPAR TAXI ONE OLD MAIN ROAD, TURN RIGHT INTO BAISLY STREET, RIGHT INTO CONNOR STREET, LEFT A AVENUE, RIGHT INTO PORT SHEPSTONE TAXI RANK. ROAD, LEFT INTO NELSON MANDELA AVENUE, RIGHT INTO PORT SHEPSTONE TAXI RANK. ROAD AND PICK AND RETURN INTO PORT SHEPSTONE TAXI RANK ALONG THE SAME ROUTE.
	RETURN JOURN ALONG NELSON AND INTO ISIPO OR LEFT INTO ISIPO OR FROM MTWALUI BAISLY STREET	EY MANDELA AVENUE RIGHT INTO REY FU OLD MAIN ROAD TO UMZUMBE M/ FU ROAD TO MABHELENI SHAYA MO ME TAXI RANK ALONG KWAHLONGW/ LEFT INTO CONNOR STREET ALONG	NOLD STREET, LEFT INTO ACKEN STREET LEFT INTO DURBAN OLD MAIN ROAD TO HIBBERDENE GESTERIAL DISTRICT COURT AT TURTON INTO MTWALUME TAXI RANK. (A TAXI RANK, DROP AND PICK UP, AND RETURN TO MTWALUME TAXI RANK. TRIBAL AUTHORITY ROAD, RIGHT INTO PORT SHEPSTONE OLD MAIN ROAD, RIGHT INTO RIGHT INTO REYNOLD STREET INTO PORT SHEPSTONE TAXI RANK AND RETURN ALONG SAME
12.7	ROUTE INTO RE 22064C22066V10	VERSE. 049101 - MTWALUME TO UMZINTO	
	INTO IFAFA BEA ALONG R104 WE OR FROM MTWALUI UMZINTO MAIN	CH, NO R84 (DROP AND PICK UP) ANI ST, RIGHT INTO UMZINTO AND PROC	UMZINTO OLD MAIN ROAD, LEFT INTO ESPERANZA MAIN ROAD TO UMZINTO, RIGHT INTO
		RK RYNIE OLD MAIN ROAD AND PROC G THE SAME ROUTE TO UMZINTO.	EED TO SCOTTBURGH HOSPITAL, RIGHT TURN INTO SCOTTBURGH TAXI RANK, DROP OFF, AND
	INTO N2 FREEW ROAD ALONG IS	AD, R104 FROM UMZINTO, LEFT INTO	PARK RYNIE ROAD RIGHT INTO N2 FREEWAY, LEFT INTO IFAFA BEACH, R84 DROP AND RETURN N ALONG MTWALUME WEST SIDE OF MTWALUME R79 LEFT INTO PORT SHESPTONE OLD MAIN E TAXI RANK.
	OR FROM UMZINTO	TAXI RANK ALONG MAIN ROAD RIGH	T TURN INTO HIBBERDENE OLD MAIN RIGHT INTO MTWALUME TAXI RANK.

2		transport Department:		
2		Transport		LGKZNG28-2021-NOV
	ALL SUIT	Province of KwaZulu-Natal		REGION: ALL
1)	Application Nur	nber: APP0134048	2)	Gazette Number: LGKZNG28-2021-NOV
3)	Applicant: B ZA ID NO. 73092259 Association: TH		4)	Applicant Address: PO BOX 465 HARDING
5)	Existing Licenc ID NO. 4702145	e Holder: SW ZANGWA 568082	6)	4680 Existing Licence Holder Address: P O BOX 465 HARDING KWAZULU NATAL
				4680
7)			8)	Operating Licence Number: LGKZN1003000321
9) 11)	Vehicle Type: M Region: UGU-O		10)	1 X 15 (SEATED) + 0 (STANDING)
12.1		0150059 - HARDING TO ORKNEY		
	LIVINGSTONE S N2, AT N2 JOIN	TREET UNTIL YOU APPROACH LIVINGSTONE / H R56 PASS UMZIMKULU, IXOPO, RICHMOND, PIE URN TOWARDS BETLEHEM, PASS BETLEHEM, L	HAWKINS STREET IN TERMARITZBURG (D	UPON REACHING THE INTERSECTION TURN LEFT INTO TERSECTION, TURN RIGHT INTO HAWKINS STREET LEADING TO ROP AND PASS), JOIN THE N3 PASS HOWICK, MOOI RIVER, JD AND STRAIGHT TO THE TAXI RANK IN ORKNEY AND USE THE
12.2	FROM APPROVI LIVINGSTONE S N2 JOIN R56, PA N1 NORTH GOIN	TREET UNTIL YOU APPROACH LIVINGSTONE / H ASS UMZIMKULU, IXOPO, RICHMOND, PIETERMA	AWKINS STREET IN ARITZBURG (DROP A	UPON REACHING THE INTERSECTION TURN LEFT INTO TERSECTION, TURN RIGHT INTO HAWKINS STREET LEADING N2 AT ND PASS), JOIN N3 TO JOHANNESBURG PROCEED UNTIL YOU JOIN SEED UNTIL JOINING R511 PROCEED TO N4 TO RUSTENBURG TAXI
12.3	2100HE61002P1	0150056 - HARDING TO CARLETONVILLE (NW)		
	LIVINGSTONE S AT N2 JOIN R56	TREET UNTIL YOU APPROACH LIVINGSTONE /H	IAWKINS STREET IN ISMITH, WARDEN VII	UPON REACHING THE INTERSECTION TURN LEFT INTO TERSECTION, TURN RIGHT INTO HAWKINS STREET LEADING TO N2 LERS, VEREENINING (DROP & PASS), JOIN M2 TO CARTONVILLE E THE SAME ROUTE.
12.4	22026D22026D0	0052013 - HARDING TAXI RANK TO WEZA SAWM	IILL.	
	STREET UNTIL	YOU APPROACH THE LIVINGSTONE / HAWKINS NG N2 AND TURN LEFT (WEZA ROAD) INTO APPI	STREET INTERSECT	ACHING THE INTERSECTION, TURN LEFT INTO LIVINGSTONE ION: TURN RIGHT INTO HAWKINS STREET LEADING TO N2. I SAWMILL. OFFLOAD, LOAD AND RETURN ALONG THE FORWARD
12.5	22026D21004R1	0052004 - HARDING TAXI RANK TO DURBAN.		
	UNTIL APPROAD AND TURN TO T ROAD, TURN RI (OFFLOAD & LO YOU JOIN SMIT	CHING LIVINGSTONE / HAWKINS STREET INTER HE RIGHT (EAST) PROCEED AND TURN LEFT IN GHT TO OLD MAIN ROAD (TE HUIS), TURN RIGH AD), (SWINTON ROAD), PROCED TO N2 UNTIL	SECTION, TURN RIG ITO JOYNER ROAD, 1 T TO MOBENI ROAD YOU JOIN SMITH ST	G THE INTERSECTION, TURN LEFT INTO LIVINGSTONE STREET HT INTO HAWKINS STREET LEADING TO N2. PROCEED ALONG N2 'URN LEFT INTO PROSPECTON ROAD, TURN RIGHT TO WILCOX JOIN HIMALAYAS ROAD (PENDLEBURY ROAD), TO RANK 59A REET, WARWICK AVENUE, OLD DUTCH ROAD, CENTENARY UNTIL IIL YOU REACH RANK B. OFFLOAD, LOAD AND RETURN ALONG THE
12.6	22026D22026D0	0052007 - HARDING TAXI RANK TO IZINGOLWEN	II.	
	STREET UNTIL	YOU APPROACH THE LIVINGSTONE / HAWKINS	STREET INTERSECT	REACHING THE INTERSECTION YOU TURN LEFT INTO LIVINGSTONE ION; TURN RIGHT INTO HAWKINS STREET LEADING TO N2. TO THE RIGHT INTO APPROVED TAXI RANK IN IZINGOLWENI.
12.7		0052008 - HARDING TAXI RANK TO PIETERMARI		
	APPROACHING LEFT (WEST) PF PIETERMARITZE	THE LIVINGSTONE / HAWKINS STREET INTERSE ROCEED UNTIL TURNING RIGHT TO R56. PROCE	ECTION AND TURN R ED ALONG R56 AND OR TURN LEFT INT(NTERSECTION, TURN LEFT INTO LIVINGSTONE STREET UNTIL IGHT INTO HAWKINS STREET LEADING TO N2. AT N2, TURN TO THE PASS UMZIMKULU, IXOPO, RICHMOND, AND AT O COMMERCIAL ROAD UNTIL JOINING LONGMARKET STREET INTO NG THE FORWARD ROUTE IN REVERSE.
	ONLY DROP OF	F AT MZIMKHULU, IXOPO AND RICHMOND.		
12.8	22026D22024E1	0052009 - HARDING TAXI RANK TO KOKSTAD.		
	STREET UNTIL Y	YOU APPROACH THE LIVINGSTONE / HAWKINS	STREET INTERSECT	EACHING THE INTERSECTION, TURN LEFT INTO LIVINGSTONE ION TURN RIGHT INTO HAWKINS STREET LEADING TO N2. DVED TAXI RANK IN KOKSTAD TAXI RANK OFFLOAD, LOAD AND
12.9	22026D22026D0	0052010 - HARDING TAXI RANK TO EGUGWINI.		
	STREET UNTIL A	APPROACHING THE LIVINGSTONE / HAWKINS S	TREET INTERSECTIO	CHING THE INTERSECTION, TURN LEFT INTO LIVINGSTONE IN; TURN RIGHT INTO HAWKINS STREET LEADING TO N2. E LEFT TO UMZIMKULU ROAD AND PROCEED INTO APPROVED ITE IN REVERSE.
12.10	FROM APPROVI	APPROACHING THE LIVINGSTONE / HAWKINS S TURN RIGHT (EAST), PROCEED INTO APPROVE	D STREET UPON REA	ACHING THE INTERSECTION TURN LEFT INTO LIVINGSTONE IN, TURN RIGHT INTO HAWKINS STREET LEADING TO N2. PROCEED MBOTHO. OFFLOAD, LOAD AND RETURN ALONG THE FORWARD

		transport	
25		transport Department:	GAZETTE
1		Transport	LGKZNG28-2021-NOV
	AUDITALIAN SALAR	Province of KwaZulu-Natal	REGION: ALL
12.11	22026D22026D0	0052016 - HARDING TAXI RANK TO NYUSWA.	
	STREET UNTIL	YOU APPROACH THE LIVINGSTONE / HAWKINS S	STREET UPON REACHING THE INTERSECTION, YOU TURN LEFT INTO LIVINGSTONE REET INTERSECTION; TURN RIGHT INTO HAWKINS STREET LEADING TO N2. APPROVED TAXI RANK IN NYUSWA. OFFLOAD, LOAD AND RETURN ALONG THE
12.12	22026D22067A1	0052006 - HARDING TO PORT SHEPSTONE	
	UNTIL APPROAC ALONG N2, TUR	CHING THE LIVINGSTONE / HAWKINS STREET INT	ET UPON REACHING THE INTERSECTION, TURN LEFT INTO LIVINGSTONE STREET ERSECTION, AND TURN RIGHT INTO HAWKINS STREET LEADING TO N2. PROCEED OVED TAXI RANK IN PORT SHEPSTONE. OFFLOAD, LOAD AND RETURN ALONG THE
12.13	FROM APPROVE STREET UNTIL A ALONG N2 AND	APPROACHING THE LIVINGSTONE / HAWKINS ST	STREET UPON REACHING THE INTERSECTION, YOU TURN LEFT INTO LIVINGSTONE REET INTERSECTION; TURN RIGHT INTO HAWKINS STREET LEADING TO N2. PROCEED TAXI RANK IN IKHWEZI (WEZA ROAD). OFFLOAD, LOAD AND RETURN ALONG THE
12.14	22026D22026D0	0052015 - HARDING TO SANTOMBE	
	STREET UNTIL	APPROACHING LIVINGSTONE / HAWKINS STREET TURN RIGHT (EAST), PROCEED INTO APPROVED	STREET UPON REACHING THE INTERSECTION, TURN LEFT INTO LIVINGSTONE INTERSECTION, TURN RIGHT INTO HAWKINS STREET LEADING TO N2. PROCEED TAXI RANK IN SANTOMBE. OFFLOAD, LOAD AND RETURN ALONG THE FORWARD
12.15	22026D22026D0	0052017 - HARDING TO RIETVLEI	
	STREET UNTIL ALONG N2 AND	APPROACHING THE LIVINGSTONE/HAWKINS STR	STREET UPON REACHING THE INTERSECTION, TURN LEFT INTO LIVINGSTONE EET INTERSECTION; TURN RIGHT INTO HAWKINS STREET LEADING TO N2. PROCEED 56 (MANUBER) AND TURN RIGHT AND PROCEED INTO APPROVED TAXI RANK IN ROUTE IN REVERSE.
12.16	22026D22026D0	0052018 - HARDING TO NGUNJINI	
	STREET UNTIL	YOU APPROACH THE LIVINGSTONE / HAWKINS S	STREET UPON REACHING THE INTERSECTION, YOU TURN LEFT INTO LIVINGSTONE IREET INTERSECTION; TURN RIGHT INTO HAWKINS STREET LEADING TO N2. I TURN TO THE RIGHT AT SINGISI ROAD AND PROCEED INTO APPROVED TAXI RANK RD ROUTE IN REVERSE.
12.17	22026D22026D0	0052019 - HARDING TO KWA-GQIGQA	
	UNTIL APPROAD	CHING THE LIVINGSTONE / HAWKINS STREET INT	STREET UPON REACHING THE INTERSECTION, LEFT INTO LIVINGSTONE STREET ERSECTION, TURN RIGHT INTO HAWKINS STREET LEADING TO N2. AT HAWKINS YOU TURN TO THE LEFT TO KWA-GQIGQA ROAD P327 AND PROCEED INTO IE FORWARD ROUTE IN REVERSE.
12.18	22026D22026D0	0052020 - HARDING TO KWAMACHI	
	LEFT INTO LIVIN ROAD UNTIL YO	IGSTONE STREET UNTIL YOU APPROACH THE LI	ET UPON REACHING THE LIVINGSTONE / FIELD STREET INTERSECTION, YOU TURN /INGSTONE / HAWKINS STREET YOU TURN TO THE LEFT AND PROCEED WITH BIZANA AND PROCEED INTO APPROVED TAXI RANK. OFFLOAD, LOAD AND RETURN ALONG
12.19	22026D22026D0	0052011 - HARDING TO KWA-JALI	
	STREET UNTIL / PROCEED ALON	APPROACHING THE LIVINGSTONE / HAWKINS ST	STREET UPON REACHING THE INTERSECTION, TURN LEFT INTO LIVINGSTONE REET INTERSECTION; AND TURN RIGHT INTO HAWKINS STREET LEADING TO N2. FURNING TO THE LEFT (WEZA ROAD), PROCEED AGAIN INTO APPROVED TAXI RANK ORWARD ROUTE IN REVERSE.
12.20	2100HE32019O1	0150038 - HARDING TO MATATIELE	
	LIVINGSTONE S AT N2 TURN TO	TREET UNTIL YOU APPROACH LIVINGSTONE HAV	FT TO FIELD STREET, UPON REACHING THE INTERSECTION TURN LEFT INTO WKINS STREET INTERSECTION, TURN RIGHT INTO HAWKINS STREET LEADING TO N2, D), CEDARVILLE (OFF – LOAD) PROCEED UNTIL YOU REACH MATATIELE TAXI RANK

	transport Department: Transport Province of KwaZulu-Natal		GAZETTE LGKZNG28-2021-NOV REGION: ALL		
1)	Application Number: APP0134118	2)	Gazette Number: LGKZNG28-2021-NOV		
3)	Applicant: R ZANGWA ID NO. 8101017359082 Association: THUTHUKANI TAXI ASSOCIATION (HARDING)	4)	Applicant Address: WARD08 NDAKENI LOCATION 4680		
5)	Existing Licence Holder: SW ZANGWA ID NO. 4702145568082	6)	Existing Licence Holder Address: 8452 OAK CRESENT ORLANDO GARDENS SOWETO KWA-ZULU NATAL 1818		
7)	Type of application: DECEASED TRANSFER AND NEW OPERATING LICENCE	8)	Operating Licence Number: LKNKZN0124029		
9) 11)	Vehicle Type: MINIBUS Region: UGU-OGWINI	10)	1 X 15 (SEATED) + 0 (STANDING)		
12.1	22026D21004R10052004 - HARDING TAXI RANK TO DURBAN.				
	APPROVED TAXI RANK IN HARDING, TURN LEFT TO FIELD STREET UPON F UNTIL APPROACHING LIVINGSTONE / HAWKINS STREET INTERSECTION, TI AND TURN TO THE RIGHT (EAST) PROCEED AND TURN LEFT INTO JOYNER ROAD, TURN RIGHT TO OLD MAIN ROAD (TE HUIS), TURN RIGHT TO MOBEN (OFFLOAD & LOAD), (SWINTON ROAD), PROCEED TO N2 UNTIL YOU JOIN S YOU JOIN SMITH STREET, WARWICK AVENUE, OLD DUTCH ROAD, CENTEN, FORWARD ROUTE IN REVERSE.	JRN RIG ROAD, ⁻ II ROAD MITH ST	HT INTO HAWKINS STREET LEADING TO N2. PROCEED ALONG N2 TURN LEFT INTO PROSPECTON ROAD, TURN RIGHT TO WILCOX JOIN HIMALAYAS ROAD (PENDLEBURY ROAD), TO RANK 59A TREET, WARWICK AVENUE, OLD DUTCH ROAD, CENTENARY UNTIL		
12.2	22026D22067A10052006 - HARDING TO PORT SHEPSTONE				
	UPON LEAVING HARDING TAXI RANK, TURN LEFT TO FIELD STREET UPON UNTIL APPROACHING THE LIVINGSTONE / HAWKINS STREET INTERSECTIO ALONG N2, TURN TO THE RIGHT (EAST) AND PROCEED TO APPROVED TAX FORWARD ROUTE IN REVERSE.	N, AND	TURN RIGHT INTO HAWKINS STREET LEADING TO N2. PROCEED		
12.3	22026D22026D00052007 - HARDING TAXI RANK TO IZINGOLWENI.				
	FROM APPROVED TAXI RANK IN HARDING, TURN LEFT INTO FIELD STREET UPON REACHING THE INTERSECTION YOU TURN LEFT INTO LIVINGSTONE STREET UNTIL YOU APPROACH THE LIVINGSTONE / HAWKINS STREET INTERSECTION; TURN RIGHT INTO HAWKINS STREET LEADING TO N2. PROCEED ALONG N2AND TURN TO THE RIGHT (EAST) PROCEED UNTIL YOU TURN TO THE RIGHT INTO APPROVED TAXI RANK IN IZINGOLWENI. OFFLOAD, LOAD AND RETURN ALONG THE FORWARD ROUTE IN REVERSE.				
12.4	22026D22068T10052008 - HARDING TAXI RANK TO PIETERMARITZBURG.				
	FROM HARDING TAXI RANK, TURN LEFT TO FIELD STREET, UPON REACHIN APPROACHING THE LIVINGSTONE / HAWKINS STREET INTERSECTION AND LEFT (WEST) PROCEED UNTIL TURNING RIGHT TO R56. PROCEED ALONG F PIETERMARITZBURG EITHER TURN LEFT INTO COLLEGE ROAD OR TURN L APPROVED TAXI RANK IN PIETERMARITZBURG. OFFLOAD, LOAD AND RETU	TURN R R56 AND EFT INT	RIGHT INTO HAWKINS STREET LEADING TO N2. AT N2, TURN TO THE PASS UMZIMKULU, IXOPO, RICHMOND, AND AT O COMMERCIAL ROAD UNTIL JOINING LONGMARKET STREET INTO		
	ONLY DROP OFF AT MZIMKHULU, IXOPO AND RICHMOND.				
12.5	22026D22024E10052009 - HARDING TAXI RANK TO KOKSTAD. FROM APPROVED TAXI RANK IN HARDING TURN LEFT INTO FIELD STREET STREET UNTIL YOU APPROACH THE LIVINGSTONE / HAWKINS STREET INTI PROCEED ALONG N2 AND TURN LEFT (WEST) JOIN R56 AND PROCEED INTI RETURN ALONG THE FORWARD ROUTE IN REVERSE.	ERSECT	ION TURN RIGHT INTO HAWKINS STREET LEADING TO N2.		
12.6	22026D22026D00052010 - HARDING TAXI RANK TO EGUGWINI.				
	FROM APPROVED TAXI RANK IN HARDING TURN LEFT TO FIELD STREET UF STREET UNTIL APPROACHING THE LIVINGSTONE / HAWKINS STREET INTE PROCEED ALONG N2 AND TURN TO THE RIGHT, PROCEED UNTIL YOU TUR TAXI RANK IN GUGWINI. OFFLOAD, LOAD AND RETURN ALONG THE FORWA	RSECTION N TO TH	ON; TURN RIGHT INTO HAWKINS STREET LEADING TO N2. IE LEFT TO UMZIMKULU ROAD AND PROCEED INTO APPROVED		
12.7	22026D22026D00052011 - HARDING TO KWA-JALI	_			
	FROM APPROVED TAXI RANK IN HARDING TURN LEFT TO FIELD STREET UF STREET UNTIL APPROACHING THE LIVINGSTONE / HAWKINS STREET INTE! PROCEED ALONG N2 AND TURN LEFT (WEST), PROCEED UNTIL TURNING T IN KWA-JALI (D862). OFFLOAD, LOAD AND RETURN ALONG THE FORWARD I	RSECTIO	DN; AND TURN RIGHT INTO HAWKINS STREET LEADING TO N2. LEFT (WEZA ROAD), PROCEED AGAIN INTO APPROVED TAXI RANK		
12.8	22026D22026D00052012 - HARDING TO EKHWEZI FROM APPROVED TAXI RANK IN HARDING TURN LEFT TO FIELD STREET UF STREET UNTIL APPROACHING THE LIVINGSTONE / HAWKINS STREET INTEI ALONG N2 AND TURN LEFT (WEST) PROCEEDS INTO APPROVED TAXI RAN FORWARD ROUTE IN REVERSE.	RSECTIO	ON; TURN RIGHT INTO HAWKINS STREET LEADING TO N2. PROCEED		
12.9	22026D22026D00052013 - HARDING TAXI RANK TO WEZA SAWMILL.				
	FROM APPROVED TAXI RANK IN HARDING TURN LEFT TO FIELD STREET UP STREET UNTIL YOU APPROACH THE LIVINGSTONE / HAWKINS STREET INTI PROCEED ALONG N2 AND TURN LEFT (WEZA ROAD) INTO APPROVED TAXI ROUTE IN REVERSE.	ERSECT	ION; TURN RIGHT INTO HAWKINS STREET LEADING TO N2.		
12.10	22026D22026D00052014 - HARDING TAXI RANK TO KWA MBOTHO.				
	FROM APPROVED TAXI RANK IN HARDING TURN LEFT TO FIELD STREET UF STREET UNTIL APPROACHING THE LIVINGSTONE / HAWKINS STREET INTEI ALONG N2 AND TURN RIGHT (EAST), PROCEED INTO APPROVED TAXI RANI ROUTE IN REVERSE.	RSECTIO	ON, TURN RIGHT INTO HAWKINS STREET LEADING TO N2. PROCEED		

		transport	GAZETTE
		Transport	
	SAUE	Province of KwaZulu-Natal	REGION: ALL
12.11	22026D22026D00	0052015 - HARDING TO SANTOMBE	
	STREET UNTIL A	APPROACHING LIVINGSTONE / HAWKINS STI TURN RIGHT (EAST), PROCEED INTO APPRO	ELD STREET UPON REACHING THE INTERSECTION, TURN LEFT INTO LIVINGSTONE REET INTERSECTION, TURN RIGHT INTO HAWKINS STREET LEADING TO N2. PROCEED OVED TAXI RANK IN SANTOMBE. OFFLOAD, LOAD AND RETURN ALONG THE FORWARD
12.12	22026D22026D00	0052016 - HARDING TAXI RANK TO NYUSWA	
	STREET UNTIL Y	OU APPROACH THE LIVINGSTONE / HAWKII IG N2 AND TURN RIGHT (EAST), PROCEED IN	ELD STREET UPON REACHING THE INTERSECTION, YOU TURN LEFT INTO LIVINGSTONE NS STREET INTERSECTION; TURN RIGHT INTO HAWKINS STREET LEADING TO N2. NTO APPROVED TAXI RANK IN NYUSWA. OFFLOAD, LOAD AND RETURN ALONG THE
12.13	22026D22026D00	0052017 - HARDING TO RIETVLEI	
	STREET UNTIL A ALONG N2 AND	APPROACHING THE LIVINGSTONE/HAWKINS	ELD STREET UPON REACHING THE INTERSECTION, TURN LEFT INTO LIVINGSTONE STREET INTERSECTION; TURN RIGHT INTO HAWKINS STREET LEADING TO N2. PROCEED DIN R56 (MANUBER) AND TURN RIGHT AND PROCEED INTO APPROVED TAXI RANK IN IARD ROUTE IN REVERSE.
12.14	22026D22026D00	0052018 - HARDING TO NGUNJINI	
	STREET UNTIL Y PROCEED ALON	OU APPROACH THE LIVINGSTONE / HAWKI	ELD STREET UPON REACHING THE INTERSECTION, YOU TURN LEFT INTO LIVINGSTONE NS STREET INTERSECTION; TURN RIGHT INTO HAWKINS STREET LEADING TO N2. YOU TURN TO THE RIGHT AT SINGISI ROAD AND PROCEED INTO APPROVED TAXI RANK RWARD ROUTE IN REVERSE.
12.15	22026D22026D00	0052019 - HARDING TO KWA-GQIGQA	
	UNTIL APPROAD	HING THE LIVINGSTONE / HAWKINS STREE	ELD STREET UPON REACHING THE INTERSECTION, LEFT INTO LIVINGSTONE STREET T INTERSECTION, TURN RIGHT INTO HAWKINS STREET LEADING TO N2. AT HAWKINS JNTIL YOU TURN TO THE LEFT TO KWA-GQIGQA ROAD P327 AND PROCEED INTO VG THE FORWARD ROUTE IN REVERSE.
12.16	22026D22026D00	0052020 - HARDING TO KWAMACHI	
	LEFT INTO LIVIN ROAD UNTIL YO	IGSTONE STREET UNTIL YOU APPROACH TH	STREET UPON REACHING THE LIVINGSTONE / FIELD STREET INTERSECTION, YOU TURN HE LIVINGSTONE / HAWKINS STREET YOU TURN TO THE LEFT AND PROCEED WITH BIZANA P58 AND PROCEED INTO APPROVED TAXI RANK. OFFLOAD, LOAD AND RETURN ALONG
12.17	22026D7204W61	0052027 - HARDING TO WELKOM	
	AND JOIN ALEXA	ANDRA ROAD INTO COMMERCIAL STREET IN ILEHEM, SENEKAL, WINBURG, JOIN R73 TO	3 HAWKINS STREET INTO N2, JOIN R56, PASS UMZIMKHULU, RICHMOND, THORNVILLE, N PIETERMARITZBURG, JOIN N3 AND PASS HOWICK, MOOI RIVER, HARRISMITH, JOIN N5 VIRGINIA INTO WELKOM TAXI RANK. OFFLOAD, LOAD AND RETURN ALONG THE FORWARD
12.18	2100HE32019O1	0150038 - HARDING TO MATATIELE	
	LIVINGSTONE S AT N2 TURN TO	TREET UNTIL YOU APPROACH LIVINGSTON	RN LEFT TO FIELD STREET, UPON REACHING THE INTERSECTION TURN LEFT INTO E HAWKINS STREET INTERSECTION, TURN RIGHT INTO HAWKINS STREET LEADING TO N2, LOAD), CEDARVILLE (OFF – LOAD) PROCEED UNTIL YOU REACH MATATIELE TAXI RANK

1		transport		GAZETTE
9		Department:		LGKZNG28-2021-NOV
-	Allowand And	Transport Province of KwaZulu-Natal		REGION: ALL
1)	Application Nur	nber: APP0125239	2)	Gazette Number: LGKZNG28-2021-NOV
3)	Applicant: MM L ID NO. 45031153 Association: NY		4)	Applicant Address: P O BOX 1103 PORT SHEPSTONE
5)	Existing Licence ID NO. NOT APF	e Holder: NOT APPLICABLE °LICABLE	6)	4240 Existing Licence Holder Address: NOT APPLICABLE
7)	Type of applicat	tion: ADD AUTHORISATIONS/ROUTES	8)	Operating Licence Number: LGKZN1003000819
9) 11)	Vehicle Type: M Region: UGU-O		10)	1 X 15 (SEATED) + 0 (STANDING)
12.1	KZPRERC284723 NYANDEZULU (0 NORTON FARM, LEFT IZOTSHA F	55 - 3.1. NYANDEZULU (GUGULETHU) TO PORT S GUGULETHU) D916, TURN RIGHT TO OKHAKWEN KWANTAKA, BOMELA CHURCH, KWATATA STOI	NI, PICK UP AND DRO RE, MDLUNGWANA, S TURN LEFT MANDELA	P OFF THE PASSENGERS MADLALA, TURN RIGHT INTO P55 SANGWENI RANK, BETANIA, SPORT GROUND, KISMER FARM, TURN J. DRIVE BATES, PORT NATAL, TAJ HOTEL, TURN LEFT ROBOT AND
12.2	KZPRERC28473 ALTERNATIVE 2 NYANDEZULU (I PLANGWENI, MA PROCEED WITH	04 - 3.2 NYANDEZULU (MBUMBAZI) TO PORT SHE : MBUMBAZI) TURN RIGHT JOIN P55 ROAD PICK U XTHANGE, MANSFIELD FARM, LAYNETTE ROAD,	EPSTONE (AMENDED P AND DROP OFF KE D178 MNCHUNU ST(JRN LEFT AT ROBOT	
12.3	KZPRERC2847353 - 3.3 NYANDEZULU (GUGULETHU) TO PORT SHEPSTONE (AMENDED) ALTERNATIVE 3: NYANDEZULU (GUGULETHU) D916 PICKS UP THE PASSENGERS TURN LEFT OKHALWENI SPORT GROUND, COMMUNITY HALL ESIKHALENI, MZINDLE KWAMAFU, NO.1 THINGWANA BRIDGE, MADWALENI, MZINDLE, KWAMAFU, NO.1 THINGWANA BRIDGE MADWALENI, PICK UP THE PASSENGERS AND DROP OFF KWAMAFU, NO.2 RAILWAY TRACKING TURN RIGHT P55 USING SAME ROUTE STATE ON PARAGRAPH 02 DROP OFF THE PASSENGERS AND PICK UP RETURN BACK IN THE SAME ROUTE WITH THE PASSENGERS.			
12.4	KZPRERC2847402 - 3.4 NYANDEZULU (GUGULETHU) TO PORT SHEPSTONE (AMENDED) ALTERNATIVE 4: NYANDEZULU (GUGULETHU) D916 OKHALWENI, PICK THE PASSENGERS MADLALA, NSANGWINI, TURN TO P55 PICK UP AND DROP OFF THE PASSENGERS GO ON WITH NYANDEZULU, BOMELA, KWATATA, ASSEMBLE OF GOD, SANGWENI, PICK UP AND DROP OFF THE PASSENGERS CROSS IZOTSHA ROBOTS PROCEED WITH P55, FOSI DROP OFF AND PICK UP PASSENGERS SOUTH COAST MALL, TURN LEFT MARINE DRIVE, MYOLA DRIVE IN, MCDONALD FARM, PICK AND DROP OFF PASSENGER NASH GARAGE, BOBOYI RIVEP, DROP OFF AND PICK UP ALSO BEACH 02, DAWN VIEW SHIP WRECK, DROP OFF AND PICK UP PASSENGERS HOSPITAL CORNER STREET, MCATHUR STREET REYNOLD STREET, DENNIS SHEPSTONE STREET, QUARRY ROAD CROSS ROBOT AT NELSON MANDELA DRIVE INTO RIDER STREET INTO PORTSHEPSTONE TAXI RANK DROP OFF AND PICK UP THE PASSENGERS RETURN BACK WITH THE SAME ROUTE.			
12.5	3.5 NYANDEZUL LEFT JOIN P200 HANNES ELSA N CHURCH, PICK I BATES PORTNA	RÓAD ZEST STORE APOSTODEN, MEMEZI TURI JIAMANDT FARM PICK UP AND DROP OFF PASSI UP AND DROP OFF KZT, AT THE ROBOT TURN R	N LEFT PICK UP THE ENGERS GUMEDE FA IGHT AND JOIN N2 M	D, BUYANI, MAGWEGWE IZOTSHA STATION, AT THE ROBOTS TURN PASSENGERS AND DROP OFF PASS SKOGHIEM, KEEP ON RM, AND TURN BACK TO P200 PROCEED PAS NOWEIGEN ARBURG PICK UP AND DROP OFF TURN LEFT MANDELA DRIVE PSTONE TAXI RANK DROP OFF AND PICK UP THE PASSENGERS
12.6	KZPRERC28475 NYANDEZULU (1 MAGWEGWE PH PICK UP AND DF COLLEGE DROF AND PICK UP PA STREET QUARR	00 - ALTERNATIVE 6 MBUMBAZI) PICK UP THE PASSENGERS RETURN CK UP AND DROP OFF PASSENGERS IZOTSHA S ROP OFF TOM RIVER SMEAD, FARM KEEP ON CT 9 OFF AND PICK UP AT THE ROBOT TURN LEFT SSENGERS BOBOYI RIVER OSLO BEACH NO.1,	STATION AT THE ROE ROSS FREE WAY AB JOIN MARINE DRIVE I OSLO BEACH NO.2 D A DRIVE RIDER STRE	S NYANDEZULU SANGWENI, BETANIA SPORT GROUND BUYANI OT TURN LEFT JOIN D440, PASS VAN ROOYEN, HOUSE TIMBER, DYE HILLBILLION HOTEL DROP OFF AND PICK UP ESAYIDI FET R620 DROP OFF AND PICK UP PASS NASH GARAGE, DROP OFF JAWN VIEW SHIP WRECKM PORT SHEPSTONE HOSPITAL CORNER ET INTO PORT SHEPSTONE TAXI ASSOCIATION TAXI RANK DROP
12.7	KZPRERC2847549 - NYANDEZULU TO PORT SHEPSTONE (AMENDED) NYANDEZULU TAXI RANK PICK UP THE PASSENGERS, TURN RIGHT DAFELENI STORE ROAD A442, MAPHUMULO, NKOMO PICK UP AND DROP OFF THE PASSENGERS. DLANGENI ESIKHALENI, NDUMENI FARM TURN OFF DIP TANK, WESELI, BHULUNGA, THAFENI KWAHLONGWANA, BHEQU, BRIDGE PICK UP AND DROP OFF INSINGIZI SCHOOL D1055 BACK TO P55 PROCEED TO PORT SHEPSTONE DROP OFF THE PASSENGERS AND PICK UP RETURN BACK WITH SAME			
12.8	ROUTE. KZPRERC2847598 - NYANDEZULU TO MARGATE (AMENDED) ALTERNATIVE 1: NYANDEZULU (OHLANGENI) BOUNDARIES PICK UP AND DROP OFF THE PASSENGERS EZIMANGWENI, MAVUNDLA SCHOOL PICK UP AND DROP OFF THE PASSENGERS TURN SHELEMBE KLUSNERS FARM, STANDPIPE, MSIKABA A2410, DROP OFF AND PICK UP PASSINGERS SANGWENI TAXI RANK, BETHANI SPORT GROUND, BUYANI CROSS ROBOTS P55, FOSI SHELLY BEACH BUS STOP DROP OFF AND PICK UP PASSENGERS RETURN RIGHT AND JOIN MARINE DRIVE R620 DROP OFF AND PICK UP PASSENGERS, UNION MOTORS, DROP OFF AND PICK UP ST. MIKES DROP OFF AND PICK UP PASSENGERS FEDERATED TIMBERS, MANABA DROP OFF AND PICK UP PASSENGERS LUCKY LOMATI, MIDAS INTO MARINE DRIVE DROP OFF AND PICK UP PASSENGERS RETURN BACK WITH SAME ROUTE.			
12.9	ALTERNATIVE 2 NYANDEZULU (S	SANGWENI) TAXI RANK TURN LEFT TO ROAD D1	014, MZOTHO PICK L	IP, ZULU GUMBI, MTOLO PICK UP, NKOSI NDWALANE, IZOTSHA P OFF PASSENGERS, RETURN BACK WITH SAME ROUTE WITH

		transport Department: Transport Province of KwaZulu-N	latal	GAZETTE LGKZNG28-2021-NOV REGION: ALL
12.10	ALTERNATIVE 3: NYANDEZULU (M SANGWENI, BET CROSS ROBOTS RIGHT AND JOIN PASSENGERS S PICK UP PASSEI GO STRAIGHT T	/IBUMBAZI) PICK UP AND DROP C HANI SPORT GROUND PICK UP A S, SOUTH COAST MALL DROP OFI I MARINE DRIVE R620 DROP OFF T. MIKES R620, UVONGO BUS ST NGERS AT THE ROBOTS TURN RI	FF PASSENGERS TURN RIGHT JOIN P55 PAS ND DROP OFF PASSENGERS, BUYANI, MAGY F AND PICK UP PASSENGERS, SHELLY BEAC AND PICK UP PASSENGERS AT DICK AND PA OP DROP OFF AND PICK UP PASSENGERS, D IGHT JOIN R33 MASINENGE DROP OFF AND P K UP PASSENGERS AT MARGATE TAXI RANK	SS NYANDEZULU PICK UP AND DROP OFF PASSENGERS WEGWE, IZOTSHA STATION PICK UP AND DROP OFF P55 H DROP OFF PICK UP PASSENGERS, BUS STOP TURN IV, UNION MOTORS DROP OFF AND PICK UP JOUGLAS MITCHEL, SPORT BIRD PARK DROP OFF AND PICK UP PASSENGER, RETURN BACK TO R33 JOIN R620 RETURN BACK USING THE SAME ROUTE DROP OFF AND
12.11	ALTERNATIVE 4: NYANDEZULU (E DROP OFF PASS PASS DROP OFF DROP OFF AND BUS STOP, DOU PICK UP PASSEI TURN RIGHT INT	ESIGQOKWENI) PICK UP AND DRC SENGERS BOMELA CHURCH, FAI PASSENGERS IZOTSHA ROBOT PICK UP PASSENGERS SHELLY GLAS MITCHEL, BIRD PARK, FED NGERS MIDAS, TURN LEFT AT RC O UPLAND ROAD DROP OFF PAS	OP OFF PASSENGERS CRECHE MACHI TURN TH MISSION, KWATATA, PASS SANGWENI RAI S, KWAFOSI DROP OFF AND PICK UP PASSEI 3EACH BUS STOP, UNION MOTORS, ST. MITC ERATED TIMBERS, DROP OFF AND PICK UP F BOT INTO MARINE DRIVE,DROP OFF AND PIC	RIGHT INTO P55 NYANDEZULU KWANTAKA, PICK UP AND NK, PASS BETANIA SPORT GROUND, KLUSNER FARM NGERS SOUTH COAST MALL JOIN MARINE DRIVE R620, HEL, DROP OFF AND PICK UP PASSENGERS UVONGO PASSENGERS MANABA, LUCKY LOMATI, DROP OFF AND CK UP PASSENGER MARGATE HOTEL, MARGATE SANDS, O ERASMAS ROAD DROP OFF AT SAPS AND TURN LEFT 'H THE SAME ROUTE.

2	Department: Transport Province of KwaZulu-Natal		GAZETTE LGKZNG28-2021-NOV REGION: ALL		
1)	Application Number: APP0125255	2)	Gazette Number: LGKZNG28-2021-NOV		
3)	Applicant: ME MBHELE ID NO. 7105195462080 Association: NYANDEZULU TAXI ASSOCIATION	4)	Applicant Address: PO BOX 474 SHELLY BEACH		
5)	Existing Licence Holder: NOT APPLICABLE ID NO. NOT APPLICABLE	6)	4265 Existing Licence Holder Address: NOT APPLICABLE		
7)	Type of application: ADD AUTHORISATIONS/ROUTES	8)	Operating Licence Number: LGKZN1003000875		
9)	Vehicle Type: MINIBUS	10)	1 X 15 (SEATED) + 0 (STANDING)		
11)	Region: UGU-OGWINI				
12.1	KZPRERC2847255 - 3.1. NYANDEZULU (GUGULETHU) TO PORT SHEPS NYANDEZULU (GUGULETHU) D916, TURN RIGHT TO OKHAKWENI, PIC NORTON FARM, KWANTAKA, BOMELA CHURCH, KWATATA STORE, M LEFT IZOTSHA ROBOTS, TURN RIGHT JOIN N2 MARBURG AND TURN RIGHT INTO PORT SHEPSTONE RANK DROP OFF AND PICK UP RETU	K UP AND DRO DLUNGWANA, LEFT MANDEL)P ÓF THE PASSENGERS MADLALA, TURN RIGHT INTO P55 SANGWENI RANK, BETANIA, SPORT GROUND, KISMER FARM, TURN A DRIVE BATES, PORT NATAL, TAJ HOTEL, TURN LEFT ROBOT AND		
12.2	KZPRERC2847304 - 3.2 NYANDEZULU (MBUMBAZI) TO PORT SHEPSTONE (AMENDED) ALTERNATIVE 2: NYANDEZULU (MBUMBAZI) TURN RIGHT JOIN P55 ROAD PICK UP AND DROP OFF KEEP ON P55 ROAD PASS RAILWAY TRACKING, TURN LEFT AT PLANGWENI, MATHANGE, MANSFIELD FARM, LAYNETTE ROAD, D178 MNCHUNU STORE, PICK UP AND DROP OFF NORTON FARM, NYANDEZULU PROCEED WITH PICK UP AND DROP OFF ON PARAGRAPH 01 TURN LEFT AT ROBOT OR RIDER STREET TO PORT SHEPSTONE TAXI RANK DROP OFF THE PASSENGERS AND PICK UP THE PASSENGERS RETURN BACK SAME ROUTE.				
12.3	KZPRERC2847353 - 3.3 NYANDEZULU (GUGULETHU) TO PORT SHEPSTONE (AMENDED) ALTERNATIVE 3: NYANDEZULU (GUGULETHU) D916 PICKS UP THE PASSENGERS TURN LEFT OKHALWENI SPORT GROUND, COMMUNITY HALL ESIKHALENI, MZINDLE KWAMAFU, NO.1 THINGWANA BRIDGE, MADWALENI, MZINDLE, KWAMAFU, NO.1 THINGWANA BRIDGE MADWALENI, PICK UP THE PASSENGERS AND DROP OFF KWAMAFU, NO.2 RAILWAY TRACKING TURN RIGHT P55 USING SAME ROUTE STATE ON PARAGRAPH 02 DROP OFF THE PASSENGERS AND PICK UP RETURN BACK IN THE SAME ROUTE WITH THE PASSENGERS.				
12.4	KZPRERC2847402 - 3.4 NYANDEZULU (GUGULETHU) TO PORT SHEPSTONE (AMENDED) ALTERNATIVE 4: NYANDEZULU (GUGULETHU) D916 OKHALWENI, PICK THE PASSENGERS MADLALA, NSANGWINI, TURN TO P55 PICK UP AND DROP OFF THE PASSENGERS GO ON WITH NYANDEZULU, BOMELA, KWATATA, ASSEMBLE OF GOD, SANGWENI, PICK UP AND DROP OFF THE PASSENGERS CROSS IZOTSHA ROBOTS PROCEED WITH P55, FOSI DROP OFF AND PICK UP PASSENGERS SOUTH COAST MALL, TURN LEFT MARINE DRIVE, MYOLA DRIVE IN, MCDONALD FARM, PICK AND DROP OFF PASSENGERS NASH GARAGE, BOBOYI RIVER, DROP OFF AND PICK UP ALSO BEACH 02, DAWN VIEW SHIP WRECK, DROP OFF AND PICK UP PASSENGERS HOSPITAL CORNER STREET, MCATHUR STREET REYNOLD STREET, DENNIS SHEPSTONE STREET, QUARRY ROAD CROSS ROBOT AT NELSON MANDELA DRIVE INTO RIDER STREET INTO PORTSHEPSTONE TAXI RANK DROP OFF AND PICK UP THE PASSENGERS RETURN BACK WITH THE SAME ROUTE.				
12.5	KZPRERC2847451 - ALTERNATIVE 5 (AMENDMENT OF ROUTES) 3.5 NYANDEZULU (MBUMBAZI) PICK UP THE PASSENGERS BETANIA 3 LEFT JOIN P200 ROAD ZEST STORE APOSTODEN, MEMEZI TURN LEF HANNES ELSA NIMANDT FARM PICK UP AND DROP OFF PASSENGE CHURCH, PICK UP AND DROP OFF KZT, AT THE ROBOT TURN RIGHT BATES PORTNATAL, TAJ HOTEL PROCEED AT THE ROBOT TURN LEF AND RETURN BACK WITH THE SAME ROUTE.	t pick up the RS gumede f. And Join N2 N	PASSENGERS AND DROP OFF PASS SKOGHIEM, KEEP ON ARM, AND TURN BACK TO P200 PROCEED PAS NOWEIGEN IARBURG PICK UP AND DROP OFF TURN LEFT MANDELA DRIVE		
12.6	KZPRERC2847500 - ALTERNATIVE 6 NYANDEZULU (MBUMBAZI) PICK UP THE PASSENGERS RETURN BACK TO P55, PASS NYANDEZULU SANGWENI, BETANIA SPORT GROUND BUYANI MAGWEGWE PICK UP AND DROP OFF PASSENGERS IZOTSHA STATION AT THE ROBOT TURN LEFT JOIN D440, PASS VAN ROOYEN , HOUSE TIMBER, PICK UP AND DROP OFF TOM RIVER SMEAD, FARM KEEP ON CROSS FREE WAY ABOVE HILLBILLION HOTEL DROP OFF AND PICK UP ESAYIDI FET COLLEGE DROP OFF AND PICK UP AT THE ROBOT TURN LEFT JOIN MARINE DRIVE R620 DROP OFF AND PICK UP PASS NASH GARAGE, DROP OFF AND PICK UP PASSENGERS BOBOYI RIVER OSLO BEACH NO.1, OSLO BEACH NO.2 DAWN VIEW SHIP WRECKM PORT SHEPSTONE HOSPITAL CORNER STREET QUARRY ROAD CROSS ROBOTS AT NELSON MANDELA DRIVE RIDER STREET INTO PORT SHEPSTONE TAXI ASSOCIATION TAXI RANK DROP				
12.7	OFF PASSENGERS AND PICK UP RETURN BACK WITH THE SAME ROUTE. KZPRERC2847549 - NYANDEZULU TO PORT SHEPSTONE (AMENDED) NYANDEZULU TAXI RANK PICK UP THE PASSENGERS, TURN RIGHT DAFELENI STORE ROAD A442, MAPHUMULO, NKOMO PICK UP AND DROP OFF THE PASSENGERS. DLANGENI ESIKHALENI, NDUMENI FARM TURN OFF DIP TANK, WESELI, BHULUNGA, THAFENI KWAHLONGWANA, BHEQU, BRIDGE PICK UP AND DROP OFF INSINGIZI SCHOOL D1055 BACK TO P55 PROCEED TO PORT SHEPSTONE DROP OFF THE PASSENGERS AND PICK UP RETURN BACK WITH SAME				
12.8	ROUTE. KZPRERC2847598 - NYANDEZULU TO MARGATE (AMENDED) ALTERNATIVE 1: NYANDEZULU (OHLANGENI) BOUNDARIES PICK UP AND DROP OFF THE PASSENGERS EZIMANGWENI, MAVUNDLA SCHOOL PICK UP AND DROP OFF THE PASSENGERS TURN SHELEMBE KLUSNERS FARM, STANDPIPE, MSIKABA A2410, DROP OFF AND PICK UP PASSINGERS SANGWENI TAXI RANK, BETHANI SPORT GROUND, BUYANI CROSS ROBOTS P55, FOSI SHELLY BEACH BUS STOP DROP OFF AND PICK UP THE PASSENGERS RETURN RIGHT AND JOIN MARINE DRIVE R620 DROP OFF AND PICK UP PASSENGERS, UNION MOTORS, DROP OFF AND PICK UP TH. MIKES DROP OFF AND PICK UP PASSENGERS FEDERATED TIMBERS, MANABA DROP OFF AND PICK UP PASSENGERS LUCKY LOMATI, MIDAS INTO MARINE DRIVE DROP OFF AND PICK UP PASSENGERS MARINE DRIVE AND ARASMUS ROAD INTO R620,TO MARGATE TAXI DROP OFF AND PICK UP PASSENGERS RETURN BACK WITH SAME ROUTE.				
12.9	KZPRERC2847647 - NYANDEZULU (SANGWENI) TO MARGATE (AMENE ALTERNATIVE 2: NYANDEZULU (SANGWENI) TAXI RANK TURN LEFT TO ROAD D1014, N RIVER BOUNDARY TURN BACK AROUND TO P55 TOWARDS MARGATI PASSENGERS.	ZOTHO PICK			

		transport Department: Transport Province of KwaZulu-N	latal	GAZETTE LGKZNG28-2021-NOV REGION: ALL
12.10	ALTERNATIVE 3: NYANDEZULU (M SANGWENI, BET CROSS ROBOTS RIGHT AND JOIN PASSENGERS S PICK UP PASSEI GO STRAIGHT T	/IBUMBAZI) PICK UP AND DROP C HANI SPORT GROUND PICK UP A S, SOUTH COAST MALL DROP OFI I MARINE DRIVE R620 DROP OFF T. MIKES R620, UVONGO BUS ST NGERS AT THE ROBOTS TURN RI	FF PASSENGERS TURN RIGHT JOIN P55 PAS ND DROP OFF PASSENGERS, BUYANI, MAGY F AND PICK UP PASSENGERS, SHELLY BEAC AND PICK UP PASSENGERS AT DICK AND PA OP DROP OFF AND PICK UP PASSENGERS, D IGHT JOIN R33 MASINENGE DROP OFF AND P K UP PASSENGERS AT MARGATE TAXI RANK	SS NYANDEZULU PICK UP AND DROP OFF PASSENGERS WEGWE, IZOTSHA STATION PICK UP AND DROP OFF P55 H DROP OFF PICK UP PASSENGERS, BUS STOP TURN IV, UNION MOTORS DROP OFF AND PICK UP JOUGLAS MITCHEL, SPORT BIRD PARK DROP OFF AND PICK UP PASSENGER, RETURN BACK TO R33 JOIN R620 RETURN BACK USING THE SAME ROUTE DROP OFF AND
12.11	ALTERNATIVE 4: NYANDEZULU (E DROP OFF PASS PASS DROP OFF DROP OFF AND BUS STOP, DOU PICK UP PASSEI TURN RIGHT INT	ESIGQOKWENI) PICK UP AND DRC SENGERS BOMELA CHURCH, FAI PASSENGERS IZOTSHA ROBOT PICK UP PASSENGERS SHELLY GLAS MITCHEL, BIRD PARK, FED NGERS MIDAS, TURN LEFT AT RC O UPLAND ROAD DROP OFF PAS	OP OFF PASSENGERS CRECHE MACHI TURN TH MISSION, KWATATA, PASS SANGWENI RAI S, KWAFOSI DROP OFF AND PICK UP PASSEI 3EACH BUS STOP, UNION MOTORS, ST. MITC ERATED TIMBERS, DROP OFF AND PICK UP F BOT INTO MARINE DRIVE,DROP OFF AND PIC	RIGHT INTO P55 NYANDEZULU KWANTAKA, PICK UP AND NK, PASS BETANIA SPORT GROUND, KLUSNER FARM NGERS SOUTH COAST MALL JOIN MARINE DRIVE R620, HEL, DROP OFF AND PICK UP PASSENGERS UVONGO PASSENGERS MANABA, LUCKY LOMATI, DROP OFF AND CK UP PASSENGER MARGATE HOTEL, MARGATE SANDS, O ERASMAS ROAD DROP OFF AT SAPS AND TURN LEFT 'H THE SAME ROUTE.

		transport Department: Transport		GAZETTE LGKZNG28-2021-NOV REGION: ALL	
	STORE STORE	Province of KwaZulu-Natal			
1)	••	nber: APP0125257	2)	Gazette Number: LGKZNG28-2021-NOV	
3)	Applicant: PZ N ID NO. 7503236 Association: N		4)	Applicant Address: P O BOX 41459 IZOTSHA 4242	
5)	Existing Licenc ID NO. NOT APP	e Holder: NOT APPLICABLE PLICABLE	6)	Existing Licence Holder Address: NOT APPLICABLE	
7)	Type of applica	tion: ADD AUTHORISATIONS/ROUTES	8)	Operating Licence Number: LGKZN1003001320	
9)	Vehicle Type: N	IINIBUS	10)	1 X 15 (SEATED) + 0 (STANDING)	
11)	Region: UGU-O	GWINI			
12.1	NYANDEZULU (NORTON FARM LEFT IZOTSHA I	KWANTAKA, BOMELA CHURCH, KWATATA STOR	I, PICK UP AND DRC E, MDLUNGWANA, S URN LEFT MANDELA	P OF THE PASSENGERS MADLALA, TURN RIGHT INTO P55 SANGWENI RANK, BETANIA, SPORT GROUND, KISMER FARM, TURN J DRIVE BATES, PORT NATAL, TAJ HOTEL, TURN LEFT ROBOT AND	
12.2		04 - 3.2 NYANDEZULU (MBUMBAZI) TO PORT SHE	PSTONE (AMENDED))	
	PLANGWENI, M	MBUMBAZI) TURN RIGHT JOIN P55 ROAD PICK UF ATHANGE, MANSFIELD FARM, LAYNETTE ROAD, I	D178 MNCHUNU STO RN LEFT AT ROBOT	EP ON P55 ROAD PASS RAILWAY TRACKING, TURN LEFT AT DRE, PICK UP AND DROP OFF NORTON FARM, NYANDEZULU OR RIDER STREET TO PORT SHEPSTONE TAXI RANK DROP OFF	
12.3	KZPRERC2847353 - 3.3 NYANDEZULU (GUGULETHU) TO PORT SHEPSTONE (AMENDED) ALTERNATIVE 3: NYANDEZULU (GUGULETHU) D916 PICKS UP THE PASSENGERS TURN LEFT OKHALWENI SPORT GROUND, COMMUNITY HALL ESIKHALENI, MZINDLE KWAMAFU, NO. 1 THINGWANA BRIDGE, MADWALENI, MZINDLE, KWAMAFU, NO. 1 THINGWANA BRIDGE MADWALENI, PICK UP THE PASSENGERS AND DROP OFF KWAMAFU, NO.2 RAILWAY TRACKING TURN RIGHT P55 USING SAME ROUTE STATE ON PARAGRAPH 02 DROP OFF THE PASSENGERS AND PICK UP RETURN BACK IN THE SAME ROUTE WITH THE PASSENGERS.				
12.4	KZPRERC2847402 - 3.4 NYANDEZULU (GUGULETHU) TO PORT SHEPSTONE (AMENDED) ALTERNATIVE 4: NYANDEZULU (GUGULETHU) D916 OKHALWENI, PICK THE PASSENGERS MADLALA, NSANGWINI, TURN TO P55 PICK UP AND DROP OFF THE PASSENGERS GO ON WITH NYANDEZULU, BOMELA, KWATATA, ASSEMBLE OF GOD, SANGWENI, PICK UP AND DROP OFF THE PASSENGERS CROSS IZOTSHA ROBOTS PROCEED WITH P55, FOSI DROP OFF AND PICK UP PASSENGERS SOUTH COAST MALL, TURN LEFT MARINE DRIVE, MYOLA DRIVE IN, MCDONALD FARM, PICK AND DROP OFF PASSENGER NASH GARAGE, BOBOYI RIVER, DROP OFF AND PICK UP ALSO BEACH 0/2, DAWN VIEW SHIP WRECK, DROP OFF AND DICK UP PASSENGERS HOSPITAL CORNER STREET, MCATHUR STREET REYNOLD STREET, DENNIS SHEPSTONE STREET, QUARRY ROAD CROSS ROBOT AT NELSON MANDELA DRIVE INTO RIDER STREET INTO PORTSHEPSTONE TAXI RANK DROP OFF AND PICK UP THE PASSENGERS RETURN BACK WITH THE SAME ROUTE.				
12.5	3.5 NYANDEZUL LEFT JOIN P200 HANNES ELSA I CHURCH, PICK BATES PORTNA	RÒAD ZEST ŚTORE APOSTODEN, MEMEZI TURN NIAMANDT FARM PICK UP AND DROP OFF PASSE UP AND DROP OFF KZT, AT THE ROBOT TURN RI	I LEFT PICK UP THE NGERS GUMEDE FA GHT AND JOIN N2 M	D, BUYANI, MAGWEGWE IZOTSHA STATION, AT THE ROBOTS TURN PASSENGERS AND DROP OFF PASS SKOGHIEM, KEEP ON NRM, AND TURN BACK TO P200 PROCEED PAS NOWEIGEN ARBURG PICK UP AND DROP OFF TURN LEFT MANDELA DRIVE EPSTONE TAXI RANK DROP OFF AND PICK UP THE PASSENGERS	
12.6	AND RETURN BACK WITH THE SAME ROUTE. KZPRERC2847500 - ALTERNATIVE 6 NYANDEZULU (MBUMBAZI) PICK UP THE PASSENGERS RETURN BACK TO P55, PASS NYANDEZULU SANGWENI, BETANIA SPORT GROUND BUYANI MAGWEGWE PICK UP AND DROP OFF PASSENGERS IZOTSHA STATION AT THE ROBOT TURN LEFT JOIN D440, PASS VAN ROOYEN, HOUSE TIMBER, PICK UP AND DROP OFF TOM RIVER SMEAD, FARM KEEP ON CROSS FREE WAY ABOVE HILLBILLION HOTEL DROP OFF AND PICK UP PASS COLLEGE DROP OFF FAND PICK UP AT THE ROBOT TURN LEFT JOIN MARINE DRIVE R620 DROP OFF AND PICK UP PASS NASH GARAGE, DROP OFF AND PICK UP PASSENGERS BOBOYI RIVER OSLO BEACH NO.1, OSLO BEACH NO.2 DAWN VIEW SHIP WRECKM PORT SHEPSTONE HOSPITAL CORNER STREET QUARRY ROAD CROSS ROBOTS AT NELSON MANDELA DRIVE RIDER STREET INTO PORT SHEPSTONE TAXI ASSOCIATION TAXI RANK DROP OFF PASSENGERS AND PICK UP RETURN BACK WITH THE SAME ROUTE.				
12.7	NYANDEZULU T PASSENGERS.		GHT DAFELENI STOP	E ROAD A442, MAPHUMULO, NKOMO PICK UP AND DROP OFF THE	
	DLANGENI ESIKHALENI, NDUMENI FARM TURN OFF DIP TANK, WESELI, BHULUNGA, THAFENI KWAHLONGWANA, BHEQU, BRIDGE PICK UP AND DROP OFF INSINGIZI SCHOOL D1055 BACK TO P55 PROCEED TO PORT SHEPSTONE DROP OFF THE PASSENGERS AND PICK UP RETURN BACK WITH SAME ROUTE.				
12.8					
12.9	KZPRERC28476 ALTERNATIVE 2 NYANDEZULU (3	47 - NYANDEZULU (SANGWENI) TO MARGATE (AM : SANGWENI) TAXI RANK TURN LEFT TO ROAD D10) 14, MZOTHO PICK U	JP, ZULU GUMBI, MTOLO PICK UP, NKOSI NDWALANE, IZOTSHA P OFF PASSENGERS, RETURN BACK WITH SAME ROUTE WITH	

		transport Department: Transport Province of KwaZulu-Nat	al GAZETTE LGKZNG28-2021-NOV REGION: ALL
12.10	ALTERNATIVE 3 NYANDEZULU (M SANGWENI, BET CROSS ROBOTS RIGHT AND JOIN PASSENGERS S PICK UP PASSEI GO STRAIGHT T	BUMBAZI) PICK UP AND DROP OFF HANI SPORT GROUND PICK UP AND S, SOUTH COAST MALL DROP OFF AI I MARINE DRIVE R620 DROP OFF AN T. MIKES R620, UVONGO BUS STOP NGERS AT THE ROBOTS TURN RIGH	PASSENGERS TURN RIGHT JOIN P55 PASS NYANDEZULU PICK UP AND DROP OFF PASSENGERS DROP OFF PASSENGERS, BUYANI, MAGWEGWE, IZOTSHA STATION PICK UP AND DROP OFF P55 ND PICK UP PASSENGERS, SHELLY BEACH DROP OFF PICK UP PASSENGERS, BUS STOP TURN D PICK UP PASSENGERS AT PICK AND PAY. UNION MOTORS DROP OFF AND PICK UP DROP OFF AND PICK UP PASSENGERS, DOUGLAS MITCHEL, SPORT BIRD PARK DROP OFF AND T JOIN R33 MASINENGE DROP OFF AND PICK UP PASSENGER, RETURN BACK TO R33 JOIN R620 P PASSENGERS AT MARGATE TAXI RANK RETURN BACK USING THE SAME ROUTE DROP OFF AND
12.11	ALTERNATIVE 4 NYANDEZULU (E DROP OFF PASS PASS DROP OFF DROP OFF AND BUS STOP, DOU PICK UP PASSE TURN RIGHT INT	SIGQOKWENI) PICK UP AND DROP (SENGERS BOMELA CHURCH, FAITH I PASSENGERS IZOTSHA ROBOTS, I PICK UP PASSENGERS SHELLY BEA GLAS MITCHEL, BIRD PARK, FEDER, NGERS MIDAS, TURN LEFT AT ROBC TO UPLAND ROAD DROP OFF PASSE	O MARGATE (AMENDED) DFF PASSENGERS CRECHE MACHI TURN RIGHT INTO P55 NYANDEZULU KWANTAKA, PICK UP AND MISSION, KWATATA, PASS SANGWENI RANK, PASS BETANIA SPORT GROUND, KLUSNER FARM (WAFOSI DROP OFF AND PICK UP PASSENGERS SOUTH COAST MALL JOIN MARINE DRIVE R620, CH BUS STOP, UNION MOTORS, ST. MITCHEL, DROP OFF AND PICK UP PASSENGERS UVONGO ATED TIMBERS, DROP OFF AND PICK UP PASSENGERS MANABA, LUCKY LOMATI, DROP OFF AND TI INTO MARINE DRIVE, DROP OFF AND PICK UP PASSENGERS MANABA, LUCKY LOMATI, DROP OFF AND TI INTO MARINE DRIVE, DROP OFF AND PICK UP PASSENGER MARGATE HOTEL, MARGATE SANDS, NGERS PAVELLION AND TURN RIGHT INTO ERSAMSA ROAD DROP OFF AT SAPS AND TURN LEFT ICK UP PASSENGERS RETURN BACK WITH THE SAME ROUTE.

	transport Department: Transport Province of KwaZulu-Natal		GAZETTE LGKZNG28-2021-NOV REGION: ALL			
1)	Application Number: APP0125535	2)	Gazette Number: LGKZNG28-2021-NOV			
3)	Applicant: BPG ZULU ID NO. 6404010591087 Association: NYANDEZULU TAXI ASSOCIATION	4)	Applicant Address: P O BOX 42900 IZOTSHA			
5)	Existing Licence Holder: NOT APPLICABLE ID NO. NOT APPLICABLE	6)	4240 Existing Licence Holder Address: NOT APPLICABLE			
7)	Type of application: ADD AUTHORISATIONS/ROUTES	8)	Operating Licence Number: LGKZN1003001280			
9)	Vehicle Type: MINIBUS	10)	1 X 15 (SEATED) + 0 (STANDING)			
11)	Region: UGU-OGWINI					
12.1	KZPRERC2847255 - 3.1. NYANDEZULU (GUGULETHU) TO PORT SHEPST NYANDEZULU (GUGULETHU) D916, TURN RIGHT TO OKHAKWENI, PICK NORTON FARM, KWANTAKA, BOMELA CHURCH, KWATATA STORE, MD LEFT IZOTSHA ROBOTS, TURN RIGHT JOIN N2 MARBURG AND TURN LI RIGHT INTO PORT SHEPSTONE RANK DROP OFF AND PICK UP RETUR	UP AND DRO LUNGWANA, EFT MANDEL)P ÓFF THE PASSENGERS MADLALA, TURN RIGHT INTO P55 SANGWENI RANK, BETANIA, SPORT GROUND, KISMER FARM, TURN A DRIVE BATES, PORT NATAL, TAJ HOTEL, TURN LEFT ROBOT AND			
12.2	KZPRERC2847304 - 3.2 NYANDEZULU (MBUMBAZI) TO PORT SHEPSTOI ALTERNATIVE 2: NYANDEZULU (MBUMBAZI) TURN RIGHT JOIN P55 ROAD PICK UP AND PLANGWENI, MATHANGE, MANSFIELD FARM, LAYNETTE ROAD, D178 N PROCEED WITH PICK UP AND DROP OFF ON PARAGRAPH 01 TURN LE THE PASSENGERS AND PICK UP THE PASSENGERS RETURN BACK SA	DROP OFF KI INCHUNU ST FT AT ROBOT	EEP ON P55 ROAD PASS RAILWAY TRACKING, TURN LEFT AT ORE, PICK UP AND DROP OFF NORTON FARM, NYANDEZULU			
12.3	KZPRERC2847353 - 3.3 NYANDEZULU (GUGULETHU) TO PORT SHEPSTONE (AMENDED) ALTERNATIVE 3: NYANDEZULU (GUGULETHU) D916 PICKS UP THE PASSENGERS TURN LEFT OKHALWENI SPORT GROUND, COMMUNITY HALL ESIKHALENI, MZINDLE KWAMAFU, NO.1 THINGWANA BRIDGE, MADWALENI, MZINDLE, KWAMAFU, NO.1 THINGWANA BRIDGE MADWALENI, PICK UP THE PASSENGERS AND DROP OFF KWAMAFU, NO.2 RAILWAY TRACKING TURN RIGHT P55 USING SAME ROUTE STATE ON PARAGRAPH 02 DROP OFF THE PASSENGERS AND PICK UP RETURN BACK IN THE SAME ROUTE WITH THE PASSENGERS.					
12.4	KZPRERC2847402 - 3.4 NYANDEZULU (GUGULETHU) TO PORT SHEPSTONE (AMENDED) ALTERNATIVE 4: NYANDEZULU (GUGULETHU) D916 OKHALWENI, PICK THE PASSENGERS MADLALA, NSANGWINI, TURN TO P55 PICK UP AND DROP OFF THE PASSENGERS GO ON WITH NYANDEZULU, BOMELA, KWATATA, ASSEMBLE OF GOD, SANGWENI, PICK UP AND DROP OFF THE PASSENGERS CROSS IZOTSHA ROBOTS PROCEED WITH P55, FOSI DROP OFF AND PICK UP PASSENGERS SOUTH COAST MALL, TURN LEFT MARINE DRIVE, MYOLA DRIVE IN, MCDONALD FARM, PICK AND DROP OFF PASSENGERS NASH GARAGE, BOBOYI RIVER, DROP OFF AND PICK UP ALSO BEACH OZ, DAWN VIEW SHIP WRECK, DROP OFF AND PICK UP PASSENGERS HOSPITAL CORNER STREET, MCATHUR STREET REYNOLD STREET, DENNIS SHEPSTONE STREET, QUARRY ROAD CROSS ROBOT AT NELSON MANDELA DRIVE INTO RIDER STREET INTO PORTSHEPSTONE TAXI RANK DROP OFF AND PICK UP THE PASSENGERS RETURN BACK WITH THE SAME ROUTE.					
12.5	KZPRERC2847451 - ALTERNATIVE 5 (AMENDMENT OF ROUTES) 3.5. NYANDEZULU (MBUMBAZI) PICK UP THE PASSENGERS BETANIA SI LEFT JOIN P200 ROAD ZEST STORE APOSTODEN, MEMEZI TURN LEFT HANNES ELSA NIAMANDT FARM PICK UP AND DROP OFF PASSENGER CHURCH, PICK UP AND DROP OFF KZT, AT THE ROBOT TURN RIGHT A BATES PORTNATAL, TAJ HOTEL PROCEED AT THE ROBOT TURN LEFT AND RETURN BACK WITH THE SAME ROUTE.	PICK UP THE S GUMEDE F ND JOIN N2 M	: PASSENGERS AND DROP OFF PASS SKOGHIEM, KEEP ON ARM, AND TURN BACK TO P200 PROCEED PAS NOWEIGEN NARBURG PICK UP AND DROP OFF TURN LEFT MANDELA DRIVE			
12.6	MAGWEGWE PICK UP AND DROP OFF PASSENGERS IZOTSHA STATIO PICK UP AND DROP OFF TOM RIVER SMEAD, FARM KEEP ON CROSS F COLLEGE DROP OFF AND PICK UP AT THE ROBOT TURN LEFT JOIN M AND PICK UP PASSENGERS BOBOYI RIVER OSLO BEACH NO.1, OSLO I	KZPRERC2847500 - ALTERNATIVE 6 NYANDEZULU (MBUMBAZI) PICK UP THE PASSENGERS RETURN BACK TO P55, PASS NYANDEZULU SANGWENI, BETANIA SPORT GROUND BUYANI MAGWEGWE PICK UP AND DROP OFF PASSENGERS IZOTSHA STATION AT THE ROBOT TURN LEFT JOIN D440, PASS VAN ROOYEN , HOUSE TIMBER, PICK UP AND DROP OFF TOM RIVER SMEAD, FARM KEEP ON CROSS FREE WAY ABOVE HILLBILLION HOTEL DROP OFF AND PICK UP ESAYIDI FET COLLEGE DROP OFF AND PICK UP AT THE ROBOT TURN LEFT JOIN MARINE DRIVE R620 DROP OFF AND PICK UP PASS NASH GARAGE, DROP OFF AND PICK UP PASSENGERS BOBOYI RIVER OSLO BEACH NO.1, OSLO BEACH NO.2 DAWN VIEW SHIP WRECKM PORT SHEPSTONE HOSPITAL CORNER STREET QUARRY ROAD CROSS ROBOTS AT NELSON MANDELA DRIVE RIDER STREET INTO PORT SHEPSTONE TAXI ASSOCIATION TAXI RANK DROP				
12.7	KZPRERC2847549 - NYANDEZULU TO PORT SHEPSTONE (AMENDED) NYANDEZULU TAXI RANK PICK UP THE PASSENGERS, TURN RIGHT DA PASSENGERS. DLANGENI ESIKHALENI, NDUMENI FARM TURN OFF DIP TANK, WESELI	, BHULUNGA,	THAFENI KWAHLONGWANA, BHEQU, BRIDGE PICK UP AND DROP			
	OFF INSINGIZI SCHOOL D1055 BACK TO P55 PROCEED TO PORT SHEP ROUTE.	S FONE DRO	P OFF THE PASSENGERS AND PICK UP RETURN BACK WITH SAME			
12.8	KZPRERC2847598 - NYANDEZULU TO MARGATE (AMENDED) ALTERNATIVE 1: NYANDEZULU (OHLANGENI) BOUNDARIES PICK UP AND DROP OFF THE PASSENGERS EZIMANGWENI, MAVUNDLA SCHOOL PICK UP AND DROP OFF THE PASSENGERS TURN SHELEMBE KLUSNERS FARM, STANDPIPE, MSIKABA A2410, DROP OFF AND PICK UP PASSINGERS SANGWENI TAXI RANK, BETHANI SPORT GROUND, BUYANI CROSS ROBOTS P55, FOSI SHELLY BEACH BUS STOP DROP OFF AND PICK UP THE PASSENGERS RETURN RIGHT AND JOIN MARINE DRIVE R620 DROP OFF AND PICK UP PASSENGERS, UNION MOTORS, DROP OFF AND PICK UP THE PASSENGERS RETURN RIGHT PASSENGERS FEDERATED TIMBERS, MANABA DROP OFF AND PICK UP PASSENGERS, UNION MOTORS, DROP OFF AND PICK UP SAUNE DROP OFF AND PICK UP PASSENGERS MARINE DRIVE AND ARASMUS ROAD INTO R620, TO MARGATE TAXI DROP OFF AND PICK UP PASSENGERS RETURN BACK WITH SAME ROUTE.					
12.9	KZPRERC2847647 - NYANDEZULU (SANGWENI) TO MARGATE (AMENDE ALTERNATIVE 2: NYANDEZULU (SANGWENI) TAXI RANK TURN LEFT TO ROAD D1014, MZ RIVER BOUNDARY TURN BACK AROUND TO P55 TOWARDS MARGATE PASSENGERS.	ZOTHO PICK				

		transport Department: Transport Province of KwaZulu-Na	atal GAZETTE LGKZNG28-2021-NOV REGION: ALL
12.10	ALTERNATIVE 3 NYANDEZULU (M SANGWENI, BET CROSS ROBOTS RIGHT AND JOIN PASSENGERS S PICK UP PASSEI GO STRAIGHT T	BUMBAZI) PICK UP AND DROP OF HANI SPORT GROUND PICK UP AN S. SOUTH COAST MALL DROP OFF I MARINE DRIVE R620 DROP OFF A T. MIKES R620, UVONGO BUS STO NGERS AT THE ROBOTS TURN RIG	F PASSENGERS TURN RIGHT JOIN P55 PASS NYANDEZULU PICK UP AND DROP OFF PASSENGERS ND DROP OFF PASSENGERS, BUYANI, MAGWEGWE, IZOTSHA STATION PICK UP AND DROP OFF P55 AND PICK UP PASSENGERS, SHELLY BEACH DROP OFF PICK UP PASSENGERS, BUS STOP TURN NUD PICK UP PASSENGERS AT PICK AND PAY. UNION MOTORS DROP OFF AND PICK UP POROP OFF AND PICK UP PASSENGERS, DOUGLAS MITCHEL, SPORT BIRD PARK DROP OFF AND BHT JOIN R33 MASINENGE DROP OFF AND PICK UP PASSENGER, RETURN BACK TO R33 JOIN R620 UP PASSENGERS AT MARGATE TAXI RANK RETURN BACK USING THE SAME ROUTE DROP OFF AND
12.11	ALTERNATIVE 4 NYANDEZULU (E DROP OFF PASS PASS DROP OFF DROP OFF AND BUS STOP, DOU PICK UP PASSE TURN RIGHT INT	SIGQOKWENI) PICK UP AND DROF SENGERS BOMELA CHURCH, FAITT PASSENGERS IZOTSHA ROBOTS PICK UP PASSENGERS SHELLY BE GLAS MITCHEL, BIRD PARK, FEDEI NGERS MIDAS, TURN LEFT AT ROE TO UPLAND ROAD DROP OFF PASS	TO MARGATE (AMENDED) P OFF PASSENGERS CRECHE MACHI TURN RIGHT INTO P55 NYANDEZULU KWANTAKA, PICK UP AND H MISSION, KWATATA, PASS SANGWENI RANK, PASS BETANIA SPORT GROUND, KLUSNER FARM , KWAFOSI DROP OFF AND PICK UP PASSENGERS SOUTH COAST MALL JOIN MARINE DRIVE R620, TACH BUS STOP, UNION MOTORS, ST. MITCHEL, DROP OFF AND PICK UP PASSENGERS UVONGO RATED TIMBERS, DROP OFF AND PICK UP PASSENGERS MANABA, LUCKY LOMATI, DROP OFF AND SOT INTO MARINE DRIVE,DROP OFF AND PICK UP PASSENGER MARGATE HOTEL, MARGATE SANDS, SENGERS PAVELLION AND TURR NIGHT INTO ERASMAS ROAD DROP OFF AT SAPS AND TURN LEFT D PICK UP PASSENGERS RETURN BACK WITH THE SAME ROUTE.

2	Department: Transport Province of KwaZulu-Natal		LGKZNG28-2021-NOV REGION: ALL			
)	Application Number: APP0125536	2)	Gazette Number: LGKZNG28-2021-NOV			
3)	Applicant: BPG ZULU ID NO. 6404010591087 Association: NYANDEZULU TAXI ASSOCIATION	4)	Applicant Address: P O BOX 42900 IZOTSHA			
5)	Existing Licence Holder: NOT APPLICABLE ID NO. NOT APPLICABLE	6)	4240 Existing Licence Holder Address: NOT APPLICABLE			
7)	Type of application: ADD AUTHORISATIONS/ROUTES	8)	Operating Licence Number: LGKZN1003001281			
,)) ∣1)	Vehicle Type: MINIBUS Region: UGU-OGWINI	10)	1 X 15 (SEATED) + 0 (STANDING)			
2.1	KZPRERC2847255 - 3.1. NYANDEZULU (GUGULETHU) TO PORT SHEPS' NYANDEZULU (GUGULETHU) D916, TURN RIGHT TO OKHAKWENI, PICH NORTON FARM, KWANTAKA, BOMELA CHURCH, KWATATA STORE, MD LEFT IZOTSHA ROBOTS, TURN RIGHT JOIN N2 MARBURG AND TURN L RIGHT INTO PORT SHEPSTONE RANK DROP OFF AND PICK UP RETUR	UP AND DRO LUNGWANA, EFT MANDEL	DP OFF THE PASSENGERS MADLALA, TURN RIGHT INTO P55 SANGWENI RANK, BETANIA, SPORT GROUND, KISMER FARM, TUR A DRIVE BATES, PORT NATAL, TAJ HOTEL, TURN LEFT ROBOT AND			
2.2	KZPRERC2847304 - 3.2 NYANDEZULU (MBUMBAZI) TO PORT SHEPSTO ALTERNATIVE 2: NYANDEZULU (MBUMBAZI) TURN RIGHT JOIN P55 ROAD PICK UP AND PLANGWENI, MATHANGE, MANSFIELD FARM, LAYNETTE ROAD, D178 M PROCEED WITH PICK UP AND DROP OFF ON PARAGRAPH 01 TURN LE THE PASSENGERS AND PICK UP THE PASSENGERS RETURN BACK 5/	DROP OFF K MNCHUNU ST FT AT ROBO	EEP ON P55 ROAD PASS RAILWAY TRACKING, TURN LEFT AT ORE, PICK UP AND DROP OFF NORTON FARM, NYANDEZULU			
2.3	KZPRERC2847353 - 3.3 NYANDEZULU (GUGULETHU) TO PORT SHEPSTONE (AMENDED) ALTERNATIVE 3: NYANDEZULU (GUGULETHU) D916 PICKS UP THE PASSENGERS TURN LEFT OKHALWENI SPORT GROUND, COMMUNITY HALL ESIKHALENI, MZINDLE KWAMAFU, NO.1 THINGWANA BRIDGE, MADWALENI, MZINDLE, KWAMAFU, NO.1 THINGWANA BRIDGE MADWALENI, PICK UP THE PASSENGERS AND DROP OFF KWAMAFU, NO.2 RAILWAY TRACKING TURN RIGHT P55 USING SAME ROUTE STATE ON PARAGRAPH 02 DROP OFF THE PASSENGERS AND PICK UP RETURN BACK IN THE SAME ROUTE WITH THE PASSENGERS.					
2.4	KZPRERC2847402 - 3.4 NYANDEZULU (GUGULETHU) TO PORT SHEPSTONE (AMENDED) ALTERNATIVE 4: NYANDEZULU (GUGULETHU) D916 OKHALWENI, PICK THE PASSENGERS MADLALA, NSANGWINI, TURN TO P55 PICK UP AND DROP OFF THE PASSENGERS GO ON WITH NYANDEZULU, BOMELA, KWATATA, ASSEMBLE OF GOD, SANGWENI, PICK UP AND DROP OFF THE PASSENGERS CROSS IZOTSHA ROBOTS PROCEED WITH P55, FOSI DROP OFF AND PICK UP PASSENGERS SOUTH COAST MALL, TURN LEFT MARINE DRIVE, MYOLA DRIVE IN, MCDONALD FARM, PICK AND DROP OFF PASSENGER NASH GARAGE, BOBOYI RIVER, DROP OFF AND PICK UP ALSO BEACH 02, DAWN VIEW SHIP WRECK, DROP OFF AND PICK UP PASSENGERS HOSPITAL CORNER STREET, MCATHUR STREET REYNOLD STREET, DENNIS SHEPSTONE STREET, QUARRY ROAD CROSS ROBOT AT NELSON MANDELA DRIVE INTO RIDER STREET INTO PORTSHEPSTONE TAXI RANK DROP OFF AND PICK UP THE PASSENGERS RETURN BACK WITH THE SAME ROUTE.					
2.5	KZPRERC2847451 - ALTERNATIVE 5 (AMENDMENT OF ROUTES) 3.5 NYANDEZULU (MBUMBAZI) PICK UP THE PASSENGERS BETANIA SPORT GROUND, BUYANI, MAGWEGWE IZOTSHA STATION, AT THE ROBOTS TURN LEFT JOIN P200 ROAD ZEST STORE APOSTODEN, MEMEZI TURN LEFT PICK UP THE PASSENGERS AND DROP OFF PASS SKOGHIEM, KEEP ON HANNES ELSA NIAMANDT FARM PICK UP AND DROP OFF PASSENGERS GUMEDE FARM, AND TURN BACK TO P200 PROCEED PAS NOWEIGEN CHURCH, PICK UP AND DROP OFF KZT, AT THE ROBOT TURN RIGHT AND JOIN N2 MARBURG PICK UP AND DROP OFF TURN LEFT MANDELA DRIVE BATES PORTNATAL, TAJ HOTEL PROCEED AT THE ROBOT TURN LEFT TO PORT SHEPSTONE TAXI RANK DROP OFF AND PICK UP THE PASSENGERS AND RETURN BACK WITH THE SAME ROUTE.					
2.6	KZPRERC2847500 - ALTERNATIVE 6 NYANDEZULU (MBUMBAZI) PICK UP THE PASSENGERS RETURN BACK MAGWEGWE PICK UP AND DROP OFF PASSENGERS IZOTSHA STATIO PICK UP AND DROP OFF TOM RIVER SMEAD, FARM KEEP ON CROSS F COLLEGE DROP OFF AND PICK UP AT THE ROBOT TURN LEFT JOIN M. AND PICK UP PASSENGERS BOBOYI RIVER OSLO BEACH NO.1, OSLO STREET QUARRY ROAD CROSS ROBOTS AT NELSON MANDELA DRIVE OFF PASSENGERS AND PICK UP RETURN BACK WITH THE SAME ROU	N AT THE RO FREE WAY AE ARINE DRIVE BEACH NO.2 E RIDER STRE	BOT TURN LEFT JOIN D440, PASS VAN ROOYEN , HOUSE TIMBER, IOVE HILLBILLION HOTEL DROP OFF AND PICK UP ESAVIDI FET R620 DROP OFF AND PICK UP PASS NASH GARAGE, DROP OFF DAWN VIEW SHIP WRECKM PORT SHEPSTONE HOSPITAL CORNEF			
2.7	KZPRERC2847549 - NYANDEZULU TO PORT SHEPSTONE (AMENDED) NYANDEZULU TAXI RANK PICK UP THE PASSENGERS, TURN RIGHT D/ PASSENGERS. DLANGENI ESIKHALENI, NDUMENI FARM TURN OFF DIP TANK, WESELI OFF INSINGIZI SCHOOL D1055 BACK TO P55 PROCEED TO PORT SHEF	, BHULUNGA	, THAFENI KWAHLONGWANA, BHEQU, BRIDGE PICK UP AND DROP			
2.8	ROUTE. KZPRERC2847598 - NYANDEZULU TO MARGATE (AMENDED)					
-	ALTERNATIVE 1: NYANDEZULU (OHLANGENI) BOUNDARIES PICK UP AND DROP OFF TH THE PASSENGERS TURN SHELEMBE KLUSNERS FARM, STANDPIPE, M BETHANI SPORT GROUND, BUYANI CROSS ROBOTS P55, FOSI SHELL' AND JOIN MARINE DRIVE R620 DROP OFF AND PICK UP PASSENGERS PASSENGERS FEDERATED TIMBERS, MANABA DROP OFF AND PICK U PICK UP PASSENGERS MARINE DRIVE AND ARASMUS ROAD INTO R62 WITH SAME ROUTE.	ISIKABA A241 Y BEACH BUS , UNION MOT IP PASSENGE	O, DROP OFF AND PICK UP PASSINGERS SANGWENI TAXI RANK, STOP DROP OFF AND PICK UP THE PASSENGERS RETURN RIGHT ORS, DROP OFF AND PICK UP ST. MIKES DROP OFF AND PICK UP RS LUCKY LOMATI, MIDAS INTO MARINE DRIVE DROP OFF AND			
2.9	KZPRERC2847647 - NYANDEZULU (SANGWENI) TO MARGATE (AMENDI ALTERNATIVE 2: NYANDEZULU (SANGWENI) TAXI RANK TURN LEFT TO ROAD D1014, M RIVER BOUNDARY TURN BACK AROUND TO P55 TOWARDS MARGATE PASSENGERS.	ZOTHO PICK				

No.		transport Department: Transport Province of KwaZulu-Nat	GAZETTE LGKZNG28-2021-NOV REGION: ALL
12.10	ALTERNATIVE 3: NYANDEZULU (M SANGWENI, BET CROSS ROBOTS RIGHT AND JOIN PASSENGERS S PICK UP PASSEI GO STRAIGHT T	IBUMBAZI) PICK UP AND DROP OFF HANI SPORT GROUND PICK UP AND S, SOUTH COAST MALL DROP OFF AN I MARINE DRIVE R620 DROP OFF AN T. MIKES R620, UVONGO BUS STOP VGERS AT THE ROBOTS TURN RIGH	PASSENGERS TURN RIGHT JOIN P55 PASS NYANDEZULU PICK UP AND DROP OFF PASSENGERS DROP OFF PASSENGERS, BUYANI, MAGWEGWE, IZOTSHA STATION PICK UP AND DROP OFF P55 ID PICK UP PASSENGERS, SHELLY BEACH DROP OFF PICK UP PASSENGERS, BUS STOP TURN D PICK UP PASSENGERS AT PICK AND PAY, UNION MOTORS DROP OFF AND PICK UP DROP OFF AND PICK UP PASSENGERS, DOUGLAS MITCHEL, SPORT BIRD PARK DROP OFF AND F JOIN R33 MASINENGE DROP OFF AND PICK UP PASSENGER, RETURN BACK TO R33 JOIN R620 PASSENGERS AT MRGATE TAXI RANK RETURN BACK USING THE SAME ROUTE DROP OFF AND PASSENGERS AT MARGATE TAXI RANK RETURN BACK USING THE SAME ROUTE DROP OFF AND
12.11	ALTERNATIVE 4: NYANDEZULU (E DROP OFF PASS PASS DROP OFF DROP OFF AND BUS STOP, DOU PICK UP PASSEI TURN RIGHT INT	ESIGQOKWENI) PICK UP AND DROP (SENGERS BOMELA CHURCH, FAITH I PASSENGERS IZOTSHA ROBOTS, K PICK UP PASSENGERS SHELLY BEA GLAS MITCHEL, BIRD PARK, FEDER/ NGERS MIDAS, TURN LEFT AT ROBO O UPLAND ROAD DROP OFF PASSE	D MARGATE (AMENDED) DFF PASSENGERS CRECHE MACHI TURN RIGHT INTO P55 NYANDEZULU KWANTAKA, PICK UP AND HISSION, KWATATA, PASS SANGWENI RANK, PASS BETANIA SPORT GROUND, KLUSNER FARM WAFOSI DROP OFF AND PICK UP PASSENGERS SOUTH COAST MALL JOIN MARINE DRIVE RE20, CH BUS STOP, UNION MOTORS, ST. MITCHEL, DROP OFF AND PICK UP PASSENGERS UVONGO TED TIMBERS, DROP OFF AND PICK UP PASSENGERS MANABA, LUCKY LOMATI, DROP OFF AND T INTO MARINE DRIVE,DROP OFF AND PICK UP PASSENGER MARGATE HOTEL, MARGATE SANDS, VGERS PAVELLION AND TURN RIGHT INTO ERSAMAS ROAD DROP OFF AT SAPS AND TURN LEFT ICK UP PASSENGERS RETURN BACK WITH THE SAME ROUTE.

2	transport Department: Transport Province of KwaZulu-Natal		GAZETTE LGKZNG28-2021-NOV REGION: ALL			
I)	Application Number: APP0125537	2)	Gazette Number: LGKZNG28-2021-NOV			
3)	Applicant: BPG ZULU ID NO. 6404010591087 Association: NYANDEZULU TAXI ASSOCIATION	4)	Applicant Address: P O BOX 42900 IZOTSHA			
5)	Existing Licence Holder: NOT APPLICABLE ID NO. NOT APPLICABLE	6)	4240 Existing Licence Holder Address: NOT APPLICABLE			
')	Type of application: ADD AUTHORISATIONS/ROUTES	8)	Operating Licence Number: LGKZN1003000242			
,)) ∣1)	Vehicle Type: MINIBUS Region: UGU-OGWINI	10)	1 X 15 (SEATED) + 0 (STANDING)			
12.1	KZPRERC2847255 - 3.1. NYANDEZULU (GUGULETHU) TO PORT SHEPS' NYANDEZULU (GUGULETHU) D916, TURN RIGHT TO OKHAKWENI, PICK NORTON FARM, KWANTAKA, BOMELA CHURCH, KWATATA STORE, MD LEFT IZOTSHA ROBOTS, TURN RIGHT JOIN N2 MARBURG AND TURN L RIGHT INTO PORT SHEPSTONE RANK DROP OFF AND PICK UP RETUR	UP AND DRO LUNGWANA, EFT MANDEL	DP OFF THE PASSENGERS MADLALA, TURN RIGHT INTO P55 SANGWENI RANK, BETANIA, SPORT GROUND, KISMER FARM, TURI A DRIVE BATES, PORT NATAL, TAJ HOTEL, TURN LEFT ROBOT AND			
2.2	KZPRERC2847304 - 3.2 NYANDEZULU (MBUMBAZI) TO PORT SHEPSTO ALTERNATIVE 2: NYANDEZULU (MBUMBAZI) TURN RIGHT JOIN P55 ROAD PICK UP AND PLANGWENI, MATHANGE, MANSFIELD FARM, LAYNETTE ROAD, D178 M PROCEED WITH PICK UP AND DROP OFF ON PARAGRAPH 01 TURN LE THE PASSENGERS AND PICK UP THE PASSENGERS RETURN BACK 5/	DROP OFF KI INCHUNU ST FT AT ROBO	, EEP ON P55 ROAD PASS RAILWAY TRACKING, TURN LEFT AT ORE, PICK UP AND DROP OFF NORTON FARM, NYANDEZULU			
2.3	KZPRERC2847353 - 3.3 NYANDEZULU (GUGULETHU) TO PORT SHEPSTONE (AMENDED) ALTERNATIVE 3: NYANDEZULU (GUGULETHU) D016 PICKS UP THE PASSENGERS TURN LEFT OKHALWENI SPORT GROUND, COMMUNITY HALL ESIKHALENI, MZINDLE KWAMAFU, NO.1 THINGWANA BRIDGE, MADWALENI, MZINDLE, KWAMAFU, NO.1 THINGWANA BRIDGE MADWALENI, PICK UP THE PASSENGERS AND DROP OFF KWAMAFU, NO.2 RAILWAY TRACKING TURN RIGHT P55 USING SAME ROUTE STATE ON PARAGRAPH 02 DROP OFF THE PASSENGERS AND PICK UP RETURN BACK IN THE SAME ROUTE WITH THE PASSENGERS.					
2.4	KZPRERC2847402 - 3.4 NYANDEZULU (GUGULETHU) TO PORT SHEPSTONE (AMENDED) ALTERNATIVE 4: NYANDEZULU (GUGULETHU) D916 OKHALWENI, PICK THE PASSENGERS MADLALA, NSANGWINI, TURN TO P55 PICK UP AND DROP OFF THE PASSENGERS GO ON WITH NYANDEZULU, BOMELA, KWATATA, ASSEMBLE OF GOD, SANGWENI, PICK UP AND DROP OFF THE PASSENGERS CROSS IZOTSHA ROBOTS PROCEED WITH P55, FOSI DROP OFF AND PICK UP PASSENGERS SOUTH COAST MALL, TURN LEFT MARINE DRIVE, MYOLA DRIVE IN, MCDONALD FARM, PICK AND DROP OFF PASSENGER NASH GARAGE, BOBOYI RIVER, DROP OFF AND PICK UP ALSO BEACH 02, DAWN VIEW SHIP WRECK, DROP OFF AND PICK UP PASSENGERS HOSPITAL CORNER STREET, MCATHUR STREET REYNOLD STREET, DENNIS SHEPSTONE STREET, QUARRY ROAD CROSS ROBOT AT NELSON MANDELA DRIVE INTO RIDER STREET INTO PORTSHEPSTONE TAXI RANK DROP OFF AND PICK UP THE PASSENGERS RETURN BACK WITH THE SAME ROUTE.					
2.5	KZPRERC2847451 - ALTERNATIVE 5 (AMENDMENT OF ROUTES) 3.5 NYANDEZULU (MBUMBAZI) PICK UP THE PASSENGERS BETANIA SPORT GROUND, BUYANI, MAGWEGWE IZOTSHA STATION, AT THE ROBOTS TURN LEFT JOIN P200 ROAD ZEST STORE APOSTODEN, MEMEZI TURN LEFT PICK UP THE PASSENGERS AND DROP OFF PASS SKOGHIEM, KEEP ON HANNES ELSA NIAMANDT FARM PICK UP AND DROP OFF PASSENGERS GUMEDE FARM, AND TURN BACK TO P200 PROCEED PAS NOWEIGEN CHURCH, PICK UP AND DROP OFF KZT, AT THE ROBOT TURN RIGHT AND JOIN N2 MARBURG PICK UP AND DROP OFF TURN LEFT MANDELA DRIVE BATES PORTNATAL, TAJ HOTEL PROCEED AT THE ROBOT TURN LEFT TO PORT SHEPSTONE TAXI RANK DROP OFF AND PICK UP THE PASSENGERS AND RETURN BACK WITH THE SAME ROUTE.					
2.6	AND RETORN BACK WITH THE SAME ROUTE. KZPRERC2847500 - ALTERNATIVE 6 NYANDEZULU (MBUMBAZI) PICK UP THE PASSENGERS RETURN BACK TO P55, PASS NYANDEZULU SANGWENI, BETANIA SPORT GROUND BUYANI MAGWEGWE PICK UP AND DROP OFF PASSENGERS IZOTSHA STATION AT THE ROBOT TURN LEFT JOIN D440, PASS VAN ROOYEN, HOUSE TIMBER, PICK UP AND DROP OFF TOM RIVER SMEAD, FARM KEEP ON CROSS FREE WAY ABOVE HILLBILLION HOTEL DROP OFF AND PICK UP ESAYIDI FET COLLEGE DROP OFF AND PICK UP AT THE ROBOT TURN LEFT JOIN MARINE DRIVE R620 DROP OFF AND PICK UP PASS NASH GARAGE, DROP OFF AND PICK UP PASSENGERS BOBOYI RIVER OSLO BEACH NO.1, OSLO BEACH NO.2 DAWN VIEW SHIP WRECKM PORT SHEPSTONE HOSPITAL CORNER STREET QUARRY ROAD CROSS ROBOTS AT NELSON MANDELA DRIVE RIDER STREET INTO PORT SHEPSTONE TAXI ASSOCIATION TAXI RANK DROP OFF PASSENGERS AND PICK UP RETURN BACK WITH THE SAME ROUTE.					
2.7	KZPRERC2847549 - NYANDEZULU TO PORT SHEPSTONE (AMENDED) NYANDEZULU TAXI RANK PICK UP THE PASSENGERS, TURN RIGHT DAFELENI STORE ROAD A442, MAPHUMULO, NKOMO PICK UP AND DROP OFF THE PASSENGERS. DLANGENI ESIKHALENI, NDUMENI FARM TURN OFF DIP TANK, WESELI, BHULUNGA, THAFENI KWAHLONGWANA, BHEQU, BRIDGE PICK UP AND DROP OFF INSINGIZI SCHOOL D1055 BACK TO P55 PROCEED TO PORT SHEPSTONE DROP OFF THE PASSENGERS AND PICK UP RETURN BACK WITH SAME					
2.8	ROUTE. KZPRERC2847598 - NYANDEZULU TO MARGATE (AMENDED)					
-	KZPRERC284/598 - NYANDEZULU TO MARGATE (AMENDED) ALTERNATIVE 1: NYANDEZULU (OHLANGENI) BOUNDARIES PICK UP AND DROP OFF THE PASSENGERS EZIMANGWENI, MAVUNDLA SCHOOL PICK UP AND DROP OFF THE PASSENGERS TURN SHELEMBE KLUSNERS FARM, STANDPIPE, MSIKABA A2410, DROP OFF AND PICK UP PASSINGERS SANGWENI TAXI RANK, BETHANI SPORT GROUND, BUYANI CROSS ROBOTS P55, FOSI SHELLY BEACH BUS STOP DROP OFF AND PICK UP THE PASSENGERS RETURN RIGHT AND JOIN MARINE DRIVE R620 DROP OFF AND PICK UP PASSENGERS, UNION MOTORS, DROP OFF AND PICK UP THE PASSENGERS RETURN DICK UP PASSENGERS FEDERATED TIMBERS, MANABA DROP OFF AND PICK UP PASSENGERS LUCKY LOMATI, MIDAS INTO MARINE DRIVE DROP OFF AND PICK UP PASSENGERS MARINE DRIVE AND ARASMUS ROAD INTO R620,TO MARGATE TAXI DROP OFF AND PICK UP PASSENGERS RETURN BACK WITH SAME ROUTE.					
2.9	KZPRERC2847647 - NYANDEZULU (SANGWENI) TO MARGATE (AMENDE ALTERNATIVE 2: NYANDEZULU (SANGWENI) TAXI RANK TURN LEFT TO ROAD D1014, M RIVER BOUNDARY TURN BACK AROUND TO P55 TOWARDS MARGATE PASSENGERS.	ZOTHO PICK				

		transport Department: Transport Province of KwaZulu-N	L	GAZETTE _GKZNG28-2021-NOV REGION: ALL
12.10	ALTERNATIVE 3: NYANDEZULU (M SANGWENI, BET CROSS ROBOTS RIGHT AND JOIN PASSENGERS S PICK UP PASSEI GO STRAIGHT T	BUMBAZI) PICK UP AND DROP O HANI SPORT GROUND PICK UP A S, SOUTH COAST MALL DROP OFF I MARINE DRIVE R620 DROP OFF T. MIKES R620, UVONGO BUS ST MGERS AT THE ROBOTS TURN RI	FF PASSENGERS TURN RIGHT JOIN P55 PASS NYANDEZI ND DROP OFF PASSENGERS, BUYANI, MAGWEGWE, IZO F AND PICK UP PASSENGERS, SHELLY BEACH DROP OFF AND PICK UP PASSENGERS AT PICK AND PAY, UNION M OP DROP OFF AND PICK UP PASSENGERS, DOUGLAS MII GHT JOIN R33 MASINENGE DROP OFF AND PICK UP PASS (UP PASSENGERS AT MARGATE TAXI RANK RETURN BA	TSHA STATION PICK UP AND DROP OFF P55 PICK UP PASSENGERS, BUS STOP TURN OTORS DROP OFF AND PICK UP TCHEL, SPORT BIRD PARK DROP OFF AND SENGER, RETURN BACK TO R33 JOIN R620
12.11	ALTERNATIVE 4: NYANDEZULU (E DROP OFF PASS PASS DROP OFF DROP OFF AND BUS STOP, DOU PICK UP PASSEI TURN RIGHT INT	SIGQOKWENI) PICK UP AND DRC SENGERS BOMELA CHURCH, FAIT PASSENGERS IZOTSHA ROBOT PICK UP PASSENGERS SHELLY GLAS MITCHEL, BIRD PARK, FEDI NGERS MIDAS, TURN LEFT AT RC TO UPLAND ROAD DROP OFF PAS	II) TO MARGATE (AMENDED) JP OFF PASSENGERS CRECHE MACHI TURN RIGHT INTO ITH MISSION, KWATATA, PASS SANGWENI RANK, PASS BE S, KWAFOSI DROP OFF AND PICK UP PASSENGERS SOUT SEACH BUS STOP, UNION MOTORS, ST. MITCHEL, DROP C ERATED TIMBERS, DROP OFF AND PICK UP PASSENGERS 3BOT INTO MARINE DRIVE, DROP OFF AND PICK UP PASSEN SENGERS PAVELLION AND TURN RIGHT INTO ERASMAS D PICK UP PASSENGERS RETURN BACK WITH THE SAME	TANIA SPORT GROUND, KLUSNER FARM TH COAST MALL JOIN MARINE DRIVE R620, DFF AND PICK UP PASSENGERS UVONGO S MANABA, LUCKY LOMATI, DROP OFF AND ENGER MARGATE HOTEL, MARGATE SANDS, ROAD DROP OFF AT SAPS AND TURN LEFT

2	Department: Transport Province of KwaZulu-Natal		LGKZNG28-2021-NOV REGION: ALL			
)	Application Number: APP0125691	2)	Gazette Number: LGKZNG28-2021-NOV			
)	Applicant: BM NDWALANE ID NO. 4907165229081 Association: NYANDEZULU TAXI ASSOCIATION	4)	Applicant Address: P O BOX 43 IZOTSHA			
)	Existing Licence Holder: NOT APPLICABLE ID NO. NOT APPLICABLE	6)	4242 Existing Licence Holder Address: NOT APPLICABLE			
)	Type of application: ADD AUTHORISATIONS/ROUTES	8)	Operating Licence Number: LGKZN1003001063			
) 1)	Vehicle Type: MINIBUS Region: UGU-OGWINI	10)	1 X 15 (SEATED) + 0 (STANDING)			
2.1	KZPRERC2847255 - 3.1. NYANDEZULU (GUGULETHU) TO PORT SHEPS NYANDEZULU (GUGULETHU) D916, TURN RIGHT TO OKHAKWENI, PICH NORTON FARM, KWANTAKA, BOMELA CHURCH, KWATATA STORE, ML LEFT IZOTSHA ROBOTS, TURN RIGHT JOIN N2 MARBURG AND TURN L RIGHT INTO PORT SHEPSTONE RANK DROP OFF AND PICK UP RETUR	(UP AND DRO DLUNGWANA, .EFT MANDEL	DP OFF THE PASSENGERS MADLALA, TURN RIGHT INTO P55 SANGWENI RANK, BETANIA, SPORT GROUND, KISMER FARM, TUR A DRIVE BATES, PORT NATAL, TAJ HOTEL, TURN LEFT ROBOT AND			
2.2	KZPRERC2847304 - 3.2 NYANDEZULU (MBUMBAZI) TO PORT SHEPSTO ALTERNATIVE 2: NYANDEZULU (MBUMBAZI) TURN RIGHT JOIN P55 ROAD PICK UP AND PLANGWENI, MATHANGE, MANSFIELD FARM, LAYNETTE ROAD, D178 I PROCEED WITH PICK UP AND DROP OFF ON PARAGRAPH 01 TURN LE THE PASSENGERS AND PICK UP THE PASSENGERS RETURN BACK S/	DROP OFF K MNCHUNU ST FT AT ROBO	EEP ON P55 ROAD PASS RAILWAY TRACKING, TURN LEFT AT ORE, PICK UP AND DROP OFF NORTON FARM, NYANDEZULU			
2.3	KZPRERC2847353 - 3.3 NYANDEZULU (GUGULETHU) TO PORT SHEPSTONE (AMENDED) ALTERNATIVE 3: NYANDEZULU (GUGULETHU) 0916 PICKS UP THE PASSENGERS TURN LEFT OKHALWENI SPORT GROUND, COMMUNITY HALL ESIKHALENI, MZINDLE KWAMAFU, NO.1 THINGWANA BRIDGE, MADWALENI, MZINDLE, KWAMAFU, NO.1 THINGWANA BRIDGE MADWALENI, PICK UP THE PASSENGERS AND DROP OFF KWAMAFU, NO.2 RAILWAY TRACKING TURN RIGHT P55 USING SAME ROUTE STATE ON PARAGRAPH 02 DROP OFF THE PASSENGERS AND PICK UP RETURN BACK IN THE SAME ROUTE WITH THE PASSENGERS.					
2.4	KZPRERC2847402 - 3.4 NYANDEZULU (GUGULETHU) TO PORT SHEPSTONE (AMENDED) ALTERNATIVE 4: NYANDEZULU (GUGULETHU) D916 OKHALWENI, PICK THE PASSENGERS MADLALA, NSANGWINI, TURN TO P55 PICK UP AND DROP OFF THE PASSENGERS GO ON WITH NYANDEZULU, BOMELA, KWATATA, ASSEMBLE OF GOD, SANGWENI, PICK UP AND DROP OFF THE PASSENGERS CROSS IZOTSHA ROBOTS PROCEED WITH P55, FOSI DROP OFF AND PICK UP PASSENGERS SOUTH COAST MALL, TURN LEFT MARINE DRIVE, MYOLA DRIVE IN, MCDONALD FARM, PICK AND DROP OFF PASSENGER NASH GARAGE, BOBOYI RIVER, DROP OFF AND PICK UP ALSO BEACH 02, DAWN VIEW SHIP WRECK, DROP OFF AND PICK UP PASSENGERS HOSPITAL CORNER STREET, MCATHUR STREET REYNOLD STREET, DENNIS SHEPSTONE STREET, QUARRY ROAD CROSS ROBOT AT NELSON MANDELA DRIVE INTO RIDER STREET INTO PORTSHEPSTONE TAXI RANK DROP OFF AND PICK UP THE PASSENGERS RETURN BACK WITH THE SAME ROUTE.					
2.5	KZPRERC2847451 - ALTERNATIVE 5 (AMENDMENT OF ROUTES) 3.5 NYANDEZULU (MBUMBAZI) PICK UP THE PASSENGERS BETANIA SPORT GROUND, BUYANI, MAGWEGWE IZOTSHA STATION, AT THE ROBOTS TURN LEFT JOIN P200 ROAD ZEST STORE APOSTODEN, MEMEZI TURN LEFT PICK UP THE PASSENGERS AND DROP OFF PASS SKOGHIEM, KEEP ON HANNES ELSA NIAMANDT FARM PICK UP AND DROP OFF PASSENGERS GUMEDE FARM, AND TURN BACK TO P200 PROCEED PAS NOWEIGEN CHURCH, PICK UP AND DROP OFF KZT, AT THE ROBOT TURN RIGHT AND JOIN N2 MARBURG PICK UP AND DROP OFF TURN LEFT MANDELA DRIVE BATES PORTNATAL, TAJ HOTEL PROCEED AT THE ROBOT TURN LEFT TO PORT SHEPSTONE TAXI RANK DROP OFF AND PICK UP THE PASSENGERS AND RETURN BACK WITH THE SAME ROUTE.					
2.6	KZPRERC2847500 - ALTERNATIVE 6 KZPRERC2847500 - ALTERNATIVE 6 NYANDEZULU (MBUMBAZI) PICK UP THE PASSENGERS RETURN BACK TO P55, PASS NYANDEZULU SANGWENI, BETANIA SPORT GROUND BUYANI MAGWEGWE PICK UP AND DROP OFF PASSENGERS IZOTSHA STATION AT THE ROBOT TURN LEFT JOIN D440, PASS VAN ROOYEN, HOUSE TIMBER, PICK UP AND DROP OFF TOM RIVER SMEAD, FARM KEEP ON CROSS FREE WAY ABOVE HILLBILLION HOTEL DROP OFF AND PICK UP ESAYIDI FET COLLEGE DROP OFF AND PICK UP AT THE ROBOT TURN LEFT JOIN MARINE DRIVE R620 DROP OFF AND PICK UP PASS NASH GARAGE, DROP OFF AND PICK UP PASSENGERS BOBOYI RIVER OSLO BEACH NO.1, OSLO BEACH NO.2 DAWN VIEW SHIP WRECKM PORT SHEPSTONE HOSPITAL CORNER STREET QUARRY ROAD CROSS ROBOTS AT NELSON MANDELA DRIVE RIDER STREET INTO PORT SHEPSTONE TAXI ASSOCIATION TAXI RANK DROP OFF PASSENGERS AND PICK UP RETURN BACK WITH THE SAME ROUTE.					
2.7	KZPRERC2847549 - NYANDEZULU TO PORT SHEPSTONE (AMENDED) NYANDEZULU TAXI RANK PICK UP THE PASSENGERS, TURN RIGHT D. PASSENGERS. DLANGENI ESIKHALENI, NDUMENI FARM TURN OFF DIP TANK, WESEL OFF INSINGIZI SCHOOL D1055 BACK TO P55 PROCEED TO PORT SHEP	I, BHULUNGA	, THAFENI KWAHLONGWANA, BHEQU, BRIDGE PICK UP AND DROP			
2.8	ROUTE. KZPRERC2847598 - NYANDEZULU TO MARGATE (AMENDED)					
	ALTERNATIVE 1: NYANDEZULU (OHLANGENI) BOUNDARIES PICK UP AND DROP OFF TH THE PASSENGERS TURN SHELEMBE KLUSNERS FARM, STANDPIPE, N BETHANI SPORT GROUND, BUYANI CROSS ROBOTS P55, FOSI SHELL AND JOIN MARINE DRIVE R620 DROP OFF AND PICK UP PASSENGERS PASSENGERS FEDERATED TIMBERS, MANABA DROP OFF AND PICK U PICK UP PASSENGERS MARINE DRIVE AND ARASMUS ROAD INTO R62 WITH SAME ROUTE.	ISIKABA A241 Y BEACH BUS 5, UNION MOT JP PASSENGE	O, DROP OFF AND PICK UP PASSINGERS SANGWENI TAXI RANK, STOP DROP OFF AND PICK UP THE PASSENGERS RETURN RIGHT ORS, DROP OFF AND PICK UP ST. MIKES DROP OFF AND PICK UP RS LUCKY LOMATI, MIDAS INTO MARINE DRIVE DROP OFF AND			
2.9	KZPRERC2847647 - NYANDEZULU (SANGWENI) TO MARGATE (AMEND ALTERNATIVE 2: NYANDEZULU (SANGWENI) TAXI RANK TURN LEFT TO ROAD D1014, M RIVER BOUNDARY TURN BACK AROUND TO P55 TOWARDS MARGATE PASSENGERS.	ZOTHO PICK				

No.		transport Department: Transport Province of KwaZulu-Nata	GAZETTE LGKZNG28-2021-NOV REGION: ALL
12.10	ALTERNATIVE 3: NYANDEZULU (M SANGWENI, BET CROSS ROBOTS RIGHT AND JOIN PASSENGERS S PICK UP PASSEI GO STRAIGHT T	IBUMBAZI) PICK UP AND DROP OFF HANI SPORT GROUND PICK UP AND S, SOUTH COAST MALL DROP OFF AN I MARINE DRIVE R620 DROP OFF AN T. MIKES R620, UVONGO BUS STOP VGERS AT THE ROBOTS TURN RIGH	PASSENGERS TURN RIGHT JOIN P55 PASS NYANDEZULU PICK UP AND DROP OFF PASSENGERS DROP OFF PASSENGERS, BUYANI, MAGWEGWE, IZOTSHA STATION PICK UP AND DROP OFF P55 ID PICK UP PASSENGERS, SHELLY BEACH DROP OFF PICK UP PASSENGERS, BUS STOP TURN D PICK UP PASSENGERS AT PICK AND PAY. UNION MOTORS DROP OFF AND PICK UP DROP OFF AND PICK UP PASSENGERS, DOUGLAS MITCHEL, SPORT BIRD PARK DROP OFF AND T JOIN R33 MASINENGE DROP OFF AND PICK UP PASSENGER, RETURN BACK TO R33 JOIN R620 P PASSENGERS AT MRGATE TAXI RANK RETURN BACK USING THE SAME ROUTE DROP OFF AND PASSENGERS AT MARGATE TAXI RANK RETURN BACK USING THE SAME ROUTE DROP OFF AND
12.11	ALTERNATIVE 4: NYANDEZULU (E DROP OFF PASS PASS DROP OFF DROP OFF AND BUS STOP, DOU PICK UP PASSEI TURN RIGHT INT	ESIGQOKWENI) PICK UP AND DROP C SENGERS BOMELA CHURCH, FAITH M PASSENGERS IZOTSHA ROBOTS, K PICK UP PASSENGERS SHELLY BEA GLAS MITCHEL, BIRD PARK, FEDER& NGERS MIDAS, TURN LEFT AT ROBO O UPLAND ROAD DROP OFF PASSE	D MARGATE (AMENDED) DFF PASSENGERS CRECHE MACHI TURN RIGHT INTO P55 NYANDEZULU KWANTAKA, PICK UP AND MISSION, KWATATA, PASS SANGWENI RANK, PASS BETANIA SPORT GROUND, KLUSNER FARM WAFOSI DROP OFF AND PICK UP PASSENGERS SOUTH COAST MALL JOIN MARINE DRIVE R820, CH BUS STOP, UNION MOTORS, ST. MITCHEL, DROP OFF AND PICK UP PASSENGERS UVONGO ITED TIMBERS, DROP OFF AND PICK UP PASSENGERS MANABA, LUCKY LOMATI, DROP OFF AND T INTO MARINE DRIVE,DROP OFF AND PICK UP PASSENGER MARGATE HOTEL, MARGATE SANDS, NGERS PAVELLION AND TURN RIGHT INTO ERSAMAS ROAD DROP OFF AT SAPS AND TURN LEFT ICK UP PASSENGERS RETURN BACK WITH THE SAME ROUTE.

	transport Department: Transport Province of KwaZulu-Natal		GAZETTE LGKZNG28-2021-NOV REGION: ALL			
1)	Application Number: APP0128257	2)	Gazette Number: LGKZNG28-2021-NOV			
3)	Applicant: MM DLAMINI ID NO. 5304145224086 Association: NYANDEZULU TAXI ASSOCIATION	4)	Applicant Address: PO BOX 41184 PORT SHEPSTONE			
5)	Existing Licence Holder: NOT APPLICABLE ID NO. NOT APPLICABLE	6)	4240 Existing Licence Holder Address: NOT APPLICABLE			
7)	Type of application: ADD AUTHORISATIONS/ROUTES	8)	Operating Licence Number: LGKZN1003000237			
9)	Vehicle Type: MINIBUS	10)	1 X 15 (SEATED) + 0 (STANDING)			
11)	Region: UGU-OGWINI					
12.1	KZPRERC2847255 - 3.1. NYANDEZULU (GUGULETHU) TO PORT SHEPS NYANDEZULU (GUGULETHU) D916, TURN RIGHT TO OKHAKWENI, PIC NORTON FARM, KWANTAKA, BOMELA CHURCH, KWATATA STORE, MC LEFT IZOTSHA ROBOTS, TURN RIGHT JOIN N2 MARBURG AND TURN L RIGHT INTO PORT SHEPSTONE RANK DROP OFF AND PICK UP RETUR	(UP AND DRO DLUNGWANA, EFT MANDEL	DP OFF THE PASSENGERS MADLALA, TURN RIGHT INTO P55 SANGWENI RANK, BETANIA, SPORT GROUND, KISMER FARM, TURN A DRIVE BATES, PORT NATAL, TAJ HOTEL, TURN LEFT ROBOT AND			
12.2	KZPRERC2847304 - 3.2 NYANDEZULU (MBUMBAZI) TO PORT SHEPSTO ALTERNATIVE 2: NYANDEZULU (MBUMBAZI) TURN RIGHT JOIN P55 ROAD PICK UP AND PLANGWENI, MATHANGE, MANSFIELD FARM, LAYNETTE ROAD, D178 I PROCEED WITH PICK UP AND DROP OFF ON PARAGRAPH 01 TURN LE THE PASSENGERS AND PICK UP THE PASSENGERS RETURN BACK S/	DROP OFF KI MNCHUNU ST	ORE PON P55 ROAD PASS RAILWAY TRACKING, TURN LEFT AT			
12.3	KZPRERC2847353 - 3.3 NYANDEZULU (GUGULETHU) TO PORT SHEPSTONE (AMENDED) ALTERNATIVE 3: NYANDEZULU (GUGULETHU) D916 PICKS UP THE PASSENGERS TURN LEFT OKHALWENI SPORT GROUND, COMMUNITY HALL ESIKHALENI, MZINDLE KWAMAFU, NO.1 THINGWANA BRIDGE, MADWALENI, MZINDLE, KWAMAFU, NO.1 THINGWANA BRIDGE MADWALENI, PICK UP THE PASSENGERS AND DROP OFF KWAMAFU, NO.2 RAILWAY TRACKING TURN RIGHT P55 USING SAME ROUTE STATE ON PARAGRAPH 02 DROP OFF THE PASSENGERS AND PICK UP RETURN BACK IN THE SAME ROUTE WITH THE PASSENGERS.					
12.4	KZPRERC2847402 - 3.4 NYANDEZULU (GUGULETHU) TO PORT SHEPSTONE (AMENDED) ALTERNATIVE 4: NYANDEZULU (GUGULETHU) D916 OKHALWENI, PICK THE PASSENGERS MADLALA, NSANGWINI, TURN TO P55 PICK UP AND DROP OFF THE PASSENGERS GO ON WITH NYANDEZULU, BOMELA, KWATATA, ASSEMBLE OF GOD, SANGWENI, PICK UP AND DROP OFF THE PASSENGERS CROSS IZOTSHA ROBOTS PROCEED WITH P55, FOSI DROP OFF AND PICK UP PASSENGERS SOUTH COAST MALL, TURN LEFT MARINE DRIVE, MYOLA DRIVE IN, MCDONALD FARM, PICK AND DROP OFF PASSENGER NASH GARAGE, BOBOYI RIVER, DROP OFF AND PICK UP ALSO BEACH OZ, DAWN VIEW SHIP WRECK, DROP OFF AND PICK UP PASSENGERS HOSPITAL CORNER STREET, MCATHUR STREET REYNOLD STREET, DENNIS SHEPSTONE STREET, QUARRY ROAD CROSS ROBOT AT NELSON MANDELA DRIVE INTO RIDER STREET INTO PORTSHEPSTONE TAXI RANK DROP OFF AND PICK UP THE PASSENGERS RETURN BACK WITH THE SAME ROUTE.					
12.5	KZPRERC2847451 - ALTERNATIVE 5 (AMENDMENT OF ROUTES) 3.5 NYANDEZULU (MBUMBAZI) PICK UP THE PASSENGERS BETANIA SPORT GROUND, BUYANI, MAGWEGWE IZOTSHA STATION, AT THE ROBOTS TURN LEFT JOIN P200 ROAD ZEST STORE APOSTODEN, MEMEZI TURN LEFT PICK UP THE PASSENGERS AND DROP OFF PASS SKOGHIEM, KEEP ON HANNES ELSA NIAMANDT FARM PICK UP AND DROP OFF PASSENGERS GUMEDE FARM, AND TURN BACK TO P200 PROCEED PAS NOWEIGEN CHURCH, PICK UP AND DROP OFF KZT, AT THE ROBOT TURN RIGHT AND JOIN N2 MARBURG PICK UP AND DROP OFF TURN LEFT MANDELA DRIVE BATES PORTNATAL, TAJ HOTEL PROCEED AT THE ROBOT TURN LEFT TO PORT SHEPSTONE TAXI RANK DROP OFF AND PICK UP THE PASSENGERS AND RETURN BACK WITH THE SAME ROUTE.					
12.6	KZPRERC2847500 - ALTERNATIVE 6 KZPRERC2847500 - ALTERNATIVE 6 NYANDEZULU (MBUMBAZI) PICK UP THE PASSENGERS RETURN BACK TO P55, PASS NYANDEZULU SANGWENI, BETANIA SPORT GROUND BUYANI MAGWEGWE PICK UP AND DROP OFF PASSENGERS IZOTSHA STATION AT THE ROBOT TURN LEFT JOIN D440, PASS VAN ROOYEN, HOUSE TIMBER, PICK UP AND DROP OFF TOM RIVER SMEAD, FARM KEEP ON CROSS FREE WAY ABOVE HILLBILLION HOTEL DROP OFF AND PICK UP ESAYIDI FET COLLEGE DROP OFF AND PICK UP AT THE ROBOT TURN LEFT JOIN MARINE DRIVE R620 DROP OFF AND PICK UP PASS NASH GARAGE, DROP OFF AND PICK UP PASSENGERS BOBOYI RIVER OSLO BEACH NO.1, OSLO BEACH NO.2 DAWN VIEW SHIP WRECKM PORT SHEPSTONE HOSPITAL CORNER STREET QUARRY ROAD CROSS ROBOTS AT NELSON MANDELA DRIVE RIDER STREET INTO PORT SHEPSTONE TAXI ASSOCIATION TAXI RANK DROP OFF PASSENGERS AND PICK UP RETURN BACK WITH THE SAME ROUTE.					
12.7	KZPRERC2847549 - NYANDEZULU TO PORT SHEPSTONE (AMENDED) NYANDEZULU TAXI RANK PICK UP THE PASSENGERS, TURN RIGHT DAFELENI STORE ROAD A442, MAPHUMULO, NKOMO PICK UP AND DROP OFF THE PASSENGERS. DLANGENI ESIKHALENI, NDUMENI FARM TURN OFF DIP TANK, WESELI, BHULUNGA, THAFENI KWAHLONGWANA, BHEQU, BRIDGE PICK UP AND DROP OFF INSINGIZI SCHOOL D1055 BACK TO P55 PROCEED TO PORT SHEPSTONE DROP OFF THE PASSENGERS AND PICK UP RETURN BACK WITH SAME					
12.8						
12.0	KZPRERC2847598 - NYANDEZULU TO MARGATE (AMENDED) ALTERNATIVE 1: NYANDEZULU (OHLANGENI) BOUNDARIES PICK UP AND DROP OFF THE PASSENGERS EZIMANGWENI, MAVUNDLA SCHOOL PICK UP AND DROP OFF THE PASSENGERS TURN SHELEMBE KLUSNERS FARM, STANDPIPE, MSIKABA A2410, DROP OFF AND PICK UP PASSINGERS SANGWENI TAXI RANK, BETHANI SPORT GROUND, BUYANI CROSS ROBOTS P55, FOSI SHELLY BEACH BUS STOP DROP OFF AND PICK UP THE PASSENGERS RETURN RIGHT AND JOIN MARINE DRIVE R620 DROP OFF AND PICK UP PASSENGERS, UNION MOTORS, DROP OFF AND PICK UP ST. MIKES DROP OFF AND PICK UP PASSENGERS FEDERATED TIMBERS, MANABA DROP OFF AND PICK UP PASSENGERS LUCKY LOMATI, MIDAS INTO MARINE DRIVE DROP OFF AND PICK UP PASSENGERS MARINE DRIVE AND ARASMUS ROAD INTO R620,TO MARGATE TAXI DROP OFF AND PICK UP PASSENGERS RETURN BACK WITH SAME ROUTE.					
12.9	KZPRERC2847647 - NYANDEZULU (SANGWENI) TO MARGATE (AMENDI ALTERNATIVE 2: NYANDEZULU (SANGWENI) TAXI RANK TURN LEFT TO ROAD D1014, M RIVER BOUNDARY TURN BACK AROUND TO P55 TOWARDS MARGATE PASSENGERS.	ZOTHO PICK				

		transport Department: Transport Province of KwaZulu-N	atal GAZETTE LGKZNG28-2021-NOV REGION: ALL
12.10	ALTERNATIVE 3 NYANDEZULU (I SANGWENI, BET CROSS ROBOTS RIGHT AND JOIN PASSENGERS S PICK UP PASSE GO STRAIGHT T	NBUMBAZI) PICK UP AND DROP O I'HANI SPORT GROUND PICK UP A S, SOUTH COAST MALL DROP OFF I MARINE DRIVE R620 DROP OFF I MARINE DRIVE R620, UVONGO BUS ST(NGERS AT THE ROBOTS TURN RI	FF PASSENGERS TURN RIGHT JOIN P55 PASS NYANDEZULU PICK UP AND DROP OFF PASSENGERS ND DROP OFF PASSENGERS, BUYANI, MAGWEGWE, IZOTSHA STATION PICK UP AND DROP OFF P55 AND PICK UP PASSENGERS, SHELLY BEACH DROP OFF PICK UP PASSENGERS, BUS STOP TURN AND PICK UP PASSENGERS AT PICK AND PAY, UNION MOTORS DROP OFF AND PICK UP OP DROP OFF AND PICK UP PASSENGERS, DOUGLAS MITCHEL, SPORT BIRD PARK DROP OFF AND GHT JOIN R33 MASINENGE DROP OFF AND PICK UP PASSENGER, RETURN BACK TO R33 JOIN R620 (UP PASSENGERS AT MARGATE TAXI RANK RETURN BACK USING THE SAME ROUTE DROP OFF AND
12.11	ALTERNATIVE 4 NYANDEZULU (E DROP OFF PASS PASS DROP OFI DROP OFF AND BUS STOP, DOU PICK UP PASSE TURN RIGHT IN	SIGQOKWENI) PICK UP AND DRC SENGERS BOMELA CHURCH, FAIT F PASSENGERS IZOTSHA ROBOT PICK UP PASSENGERS SHELLY B IGLAS MITCHEL, BIRD PARK, FEDI NGERS MIDAS, TURN LEFT AT RO TO UPLAND ROAD DROP OFF PAS	I) TO MARGATE (AMENDED) OP OFF PASSENGERS CRECHE MACHI TURN RIGHT INTO P55 NYANDEZULU KWANTAKA, PICK UP AND 'H MISSION, KWATATA, PASS SANGWENI RANK, PASS BETANIA SPORT GROUND, KLUSNER FARM S, KWAFOSI DROP OFF AND PICK UP PASSENGERS SOUTH COAST MALL JOIN MARINE DRIVE R620, IEACH BUS STOP, UNION MOTORS, ST. MITCHEL, DROP OFF AND PICK UP PASSENGERS UVONGO ERATED TIMBERS, DROP OFF AND PICK UP PASSENGERS MANABA, LUCKY LOMATI, DROP OFF AND BOT INTO MARINE DRIVE,DROP OFF AND PICK UP PASSENGER MARGATE HOTEL, MARGATE SANDS, SENGERS PAVELLION AND TURR NIGHT INTO ERASMAS ROAD DROP OFF AT SAPS AND TURN LEFT D PICK UP PASSENGERS RETURN BACK WITH THE SAME ROUTE.

	transport		GAZETTE LGKZNG28-2021-NOV			
4	Transport Province of KwaZulu-Natal		REGION: ALL			
1)	Application Number: APP0126586	2)	Gazette Number: LGKZNG28-2021-NOV			
3)	Applicant: ML LANGA ID NO. 4111160219086 Association: NYANDEZULU TAXI ASSOCIATION	4)	Applicant Address: P.O BOX 1756 PORT SHEPSTONE 4240			
5)	Existing Licence Holder: NOT APPLICABLE ID NO. NOT APPLICABLE	6)	Existing Licence Holder Address: NOT APPLICABLE			
7)	Type of application: ADD AUTHORISATIONS/ROUTES	8)	Operating Licence Number: LGKZN1003000792			
9)	Vehicle Type: MINIBUS	10)	1 X 13 (SEATED) + 0 (STANDING)			
11)	Region: UGU-OGWINI					
12.1	LEFT IZOTSHA ROBOTS, TURN RIGHT JOIN N2 MARBURG AND TUR RIGHT INTO PORT SHEPSTONE RANK DROP OFF AND PICK UP RE	PICK UP AND DRC , MDLUNGWANA, S RN LEFT MANDEL/ TURN BACK SAME	P OFF THE PASSENGERS MADLALA, TURN RIGHT INTO P55 SANGWENI RANK, BETANIA, SPORT GROUND, KISMER FARM, TURN A DRIVE BATES, PORT NATAL, TAJ HOTEL, TURN LEFT ROBOT AND ROUTE WITH THE PASSENGERS.			
12.2	KZPRERC2847304 - 3.2 NYANDEZULU (MBUMBAZI) TO PORT SHEP ALTERNATIVE 2: NYANDEZULU (MBUMBAZI) TURN RIGHT JOIN P55 ROAD PICK UP / PLANGWENI, MATHANGE, MANSFIELD FARM, LAYNETTE ROAD, D PROCEED WITH PICK UP AND DROP OFF ON PARAGRAPH 01 TUR THE PASSENGERS AND PICK UP THE PASSENGERS RETURN BAC	AND DROP OFF KE 178 MNCHUNU STO N LEFT AT ROBOT	EP ON P55 ROAD PASS RAILWAY TRACKING, TURN LEFT AT DRE, PICK UP AND DROP OFF NORTON FARM, NYANDEZULU			
12.3	KZPRERC2847353 - 3.3 NYANDEZULU (GUGULETHU) TO PORT SHEPSTONE (AMENDED) ALTERNATIVE 3: NYANDEZULU (GUGULETHU) D916 PICKS UP THE PASSENGERS TURN LEFT OKHALWENI SPORT GROUND, COMMUNITY HALL ESIKHALENI, MZINDLE KWAMAFU, NO.1 THINGWANA BRIDGE, MADWALENI, MZINDLE, KWAMAFU, NO.1 THINGWANA BRIDGE MADWALENI, PICK UP THE PASSENGERS AND DROP OFF KWAMAFU, NO.2 RAILWAY TRACKING TURN RIGHT P55 USING SAME ROUTE STATE ON PARAGRAPH 02 DROP OFF THE PASSENGERS AND PICK UP RETURN BACK IN THE SAME ROUTE WITH THE PASSENGERS.					
12.4	ALTERNATIVE 4: NYANDEZULU (GUGULETHU) D916 OKHALWENI, PICK THE PASSEI PASSENGERS GO ON WITH NYANDEZULU, BOMELA, KWATATA, A IZOTSHA ROBOTS PROCEED WITH P55, FOSI DROP OFF AND PICK IN, MCDONALD FARM, PICK AND DROP OFF PASSENGER NASH G/ WRECK, DROP OFF AND PICK UP PASSENGERS HOSPITAL CORNI	NYANDEZULU (GUGULETHU) D916 OKHALWENI, PICK THE PASSENGERS MADLALA, NSANGWINI, TURN TO P55 PICK UP AND DROP OFF THE PASSENGERS GO ON WITH NYANDEZULU, BOMELA, KWATATA, ASSEMBLE OF GOD, SANGWENI, PICK UP AND DROP OFF THE PASSENGERS CROSS IZOTSHA ROBOTS PROCEED WITH P55, FOSI DROP OFF AND PICK UP PASSENGERS SOUTH COAST MALL, TURN LEFT MARINE DRIVE, MYOLA DRIVE IN, MCDONALD FARM, PICK AND DROP OFF PASSENGER NASH GARAGE, BODOYI RIVER, DROP OFF AND PICK UP ALSO BEACH 02, DAWN VIEW SHIP WRECK, DROP OFF AND PICK UP PASSENGERS HOSPITAL CORNER STREET, MCATHUR STREET REYNOLD STREET, DENNIS SHEPSTONE STREET, QUARRY ROAD CROSS ROBOT AT NELSON MANDELA DRIVE INTO RIDER STREET INTO PORTSHEPSTONE TAXI RANK DROP OFF AND PICK UP THE				
12.5	LEFT JOIN P200 ROAD ZEST STORE APOSTODEN, MEMEZI TURN I HANNES ELSA NIAMANDT FARM PICK UP AND DROP OFF PASSEN CHURCH, PICK UP AND DROP OFF KZT, AT THE ROBOT TURN RIG	KZPRERC2847451 - ALTERNATIVE 5 (AMENDMENT OF ROUTES) 3.5 NYANDEZULU (MBUMBAZI) PICK UP THE PASSENGERS BETANIA SPORT GROUND, BUYANI, MAGWEGWE IZOTSHA STATION, AT THE ROBOTS TURN LEFT JOIN P200 ROAD ZEST STORE APOSTODEN, MEMEZI TURN LEFT PICK UP THE PASSENGERS AND DROP OFF PASS SKOGHIEM, KEEP ON HANNES ELSA NIAMANDT FARM PICK UP AND DROP OFF PASSENGERS GUMEDE FARM, AND TURN BACK TO P200 PROCEED PAS NOWEIGEN CHURCH, PICK UP AND DROP OFF KZT, AT THE ROBOT TURN RIGHT AND ION N2 MARBURG PICK UP AND DROP OFF FUNR LEFT MANDELA DRIVE BATES PORTNATAL, TAJ HOTEL PROCEED AT THE ROBOT TURN LEFT TO PORT SHEPSTONE TAXI RANK DROP OFF AND PICK UP THE PASSENGERS				
12.6	AND RETURN BACK WITH THE SAME ROUTE. KZPRERC2847500 - ALTERNATIVE 6 NYANDEZULU (MBUMBAZI) PICK UP THE PASSENGERS RETURN BACK TO P55, PASS NYANDEZULU SANGWENI, BETANIA SPORT GROUND BUYANI MAGWEGWE PICK UP AND DROP OFF PASSENGERS IZOTSHA STATION AT THE ROBOT TURN LEFT JOIN D440, PASS VAN ROOYEN, HOUSE TIMBER, PICK UP AND DROP OFF TOM RIVER SMEAD, FARM KEEP ON CROSS FREE WAY ABOVE HILLBILLION HOTEL DROP OFF AND PICK UP ESAYIDI FET COLLEGE DROP OFF AND PICK UP AT THE ROBOT TURN LEFT JOIN MARINE DRIVE R620 DROP OFF AND PICK UP PASSENGERS BOBOYI RIVER OSLO BEACH NO.1, OSLO BEACH NO.2 DAWN VIEW SHIP WRECKM PORT SHEPSTONE HOSPITAL CORNER STREET QUARRY ROAD CROSS ROBOTS AT NELSON MANDELA DRIVE RIDER STREET INTO PORT SHEPSTONE TAXI ASSOCIATION TAXI RANK DROP OFF PASSENGERS AND PICK UP RETURN BACK WITH THE SAME ROUTE.					
12.7	KZPRERC2847549 - NYANDEZULU TO PORT SHEPSTONE (AMENDED) NYANDEZULU TAXI RANK PICK UP THE PASSENGERS, TURN RIGHT DAFELENI STORE ROAD A442, MAPHUMULO, NKOMO PICK UP AND DROP OFF THE PASSENGERS. DLANGENI ESIKHALENI, NDUMENI FARM TURN OFF DIP TANK, WESELI, BHULUNGA, THAFENI KWAHLONGWANA, BHEQU, BRIDGE PICK UP AND DROP					
	OFF INSINGIZI SCHOOL D1055 BACK TO P55 PROCEED TO PORT S ROUTE.					
12.8	KZPRERC2847598 - NYANDEZULU TO MARGATE (AMENDED) ALTERNATIVE 1: NYANDEZULU (OHLANGENI) BOUNDARIES PICK UP AND DROP OFF THE PASSENGERS EZIMANGWENI, MAVUNDLA SCHOOL PICK UP AND DROP OFF THE PASSENGERS TURN SHELEMBE KLUSNERS FARM, STANDPIPE, MSIKABA A2410, DROP OFF AND PICK UP PASSINGERS SANGWENI TAXI RANK, BETHANI SPORT GROUND, BUYANI OROSS ROBOTS P55, FOSI SHELLY BEACH BUS STOP DROP OFF AND PICK UP PASSENGERS RETURN RIGHT AND JOIN MARINE DRIVE R620 DROP OFF AND PICK UP PASSENGERS, UNION MOTORS, DROP OFF AND PICK UP ST. MIKES DROP OFF AND PICK UP PASSENGERS FEDERATED TIMBERS, MANABA DROP OFF AND PICK UP PASSENGERS LUCKY LOMATI, MIDAS INTO MARINE DRIVE DROP OFF AND PICK UP PASSENGERS MARINE DRIVE AND ARASMUS ROAD INTO R620,TO MARGATE TAXI DROP OFF AND PICK UP PASSENGERS RETURN BACK					
12.9	WITH SAME ROUTE. KZPRERC2847647 - NYANDEZULU (SANGWENI) TO MARGATE (AMENDED) ALTERNATIVE 2: NYANDEZULU (SANGWENI) TAXI RANK TURN LEFT TO ROAD D1014, MZOTHO PICK UP, ZULU GUMBI, MTOLO PICK UP, NKOSI NDWALANE, IZOTSHA RIVER BOUNDARY TURN BACK AROUND TO P55 TOWARDS MARGATE PICK UP DROP OFF PASSENGERS, RETURN BACK WITH SAME ROUTE WITH PASSENGERS.					

		transport Department: Transport Province of KwaZulu-Na	atal GAZETTE LGKZNG28-2021-NOV REGION: ALL
12.10	ALTERNATIVE 3 NYANDEZULU (I SANGWENI, BET CROSS ROBOTS RIGHT AND JOIN PASSENGERS S PICK UP PASSE GO STRAIGHT T	NBUMBAZI) PICK UP AND DROP OF IHANI SPORT GROUND PICK UP AN S, SOUTH COAST MALL DROP OFF N MARINE DRIVE R620 DROP OFF A IT. MIKES R620, UVONGO BUS STO NGERS AT THE ROBOTS TURN RIG	FF PASSENGERS TURN RIGHT JOIN P55 PASS NYANDEZULU PICK UP AND DROP OFF PASSENGERS ND DROP OFF PASSENGERS, BUYANI, MAGWEGWE, IZOTSHA STATION PICK UP AND DROP OFF P55 AND PICK UP PASSENGERS, SHELLY BEACH DROP OFF PICK UP PASSENGERS, BUS STOP TURN NAD PICK UP PASSENGERS AT PICK AND PAY, UNION MOTORS DROP OFF AND PICK UP PD DROP OFF AND PICK UP PASSENGERS, DOUGLAS MITCHEL, SPORT BIRD PARK DROP OFF AND BHT JOIN R33 MASINENGE DROP OFF AND PICK UP PASSENGER, RETURN BACK TO R33 JOIN R620 UP PASSENGERS AT MARGATE TAXI RANK RETURN BACK USING THE SAME ROUTE DROP OFF AND
12.11	ALTERNATIVE 4 NYANDEZULU (E DROP OFF PAS: PASS DROP OFI DROP OFF AND BUS STOP, DOU PICK UP PASSE TURN RIGHT IN	SIGQOKWENI) PICK UP AND DROF SENGERS BOMELA CHURCH, FAITI F PASSENGERS IZOTSHA ROBOTS PICK UP PASSENGERS SHELLY BE IGLAS MITCHEL, BIRD PARK, FEDE NGERS MIDAS, TURN LEFT AT ROE TO UPLAND ROAD DROP OFF PASS) TO MARGATE (AMENDED) P OFF PASSENGERS CRECHE MACHI TURN RIGHT INTO P55 NYANDEZULU KWANTAKA, PICK UP AND H MISSION, KWATATA, PASS SANGWENI RANK, PASS BETANIA SPORT GROUND, KLUSNER FARM), KWAFOSI DROP OFF AND PICK UP PASSENGERS SOUTH COAST MALL JOIN MARINE DRIVE R620, EACH BUS STOP, UNION MOTORS, ST. MITCHEL, DROP OFF AND PICK UP PASSENGERS UVONGO (RATED TIMBERS, DROP OFF AND PICK UP PASSENGERS MANABA, LUCKY LOMATI, DROP OFF AND 30T INTO MARINE DRIVE,DROP OFF AND PICK UP PASSENGER MARGATE HOTEL, MARGATE SANDS, SENGERS PAVELLION AND TURR NIGHT INTO ERASMAS ROAD DROP OFF AT SAPS AND TURN LEFT D PICK UP PASSENGERS RETURN BACK WITH THE SAME ROUTE.

	transport Department: Transport Province of KwaZulu-Natal		GAZETTE LGKZNG28-2021-NOV REGION: ALL			
1)	Application Number: APP0127015	2)	Gazette Number: LGKZNG28-2021-NOV			
3)	Applicant: MM DLAMINI ID NO. 5304145224086 Association: NYANDEZULU TAXI ASSOCIATION	4)	Applicant Address: PO BOX 41184 PORT SHEPSTONE			
5)	Existing Licence Holder: NOT APPLICABLE ID NO. NOT APPLICABLE	6)	4240 Existing Licence Holder Address: NOT APPLICABLE			
7)	Type of application: ADD AUTHORISATIONS/ROUTES	8)	Operating Licence Number: LGKZN1003001100			
9)	Vehicle Type: MINIBUS	10)	1 X 14 (SEATED) + 0 (STANDING)			
11)	Region: UGU-OGWINI					
12.1	KZPRERC2847255 - 3.1. NYANDEZULU (GUGULETHU) TO PORT SHEPS NYANDEZULU (GUGULETHU) D916, TURN RIGHT TO OKHAKWENI, PIC NORTON FARM, KWANTAKA, BOMELA CHURCH, KWATATA STORE, MI LEFT IZOTSHA ROBOTS, TURN RIGHT JOIN N2 MARBURG AND TURN I RIGHT INTO PORT SHEPSTONE RANK DROP OFF AND PICK UP RETUR	K UP AND DRO DLUNGWANA, LEFT MANDEL	DP OFF THE PASSENGERS MADLALA, TURN RIGHT INTO P55 SANGWENI RANK, BETANIA, SPORT GROUND, KISMER FARM, TURN A DRIVE BATES, PORT NATAL, TAJ HOTEL, TURN LEFT ROBOT AND			
12.2	KZPRERC2847304 - 3.2 NYANDEZULU (MBUMBAZI) TO PORT SHEPSTC ALTERNATIVE 2: NYANDEZULU (MBUMBAZI) TURN RIGHT JOIN P55 ROAD PICK UP AND PLANGWENI, MATHANGE, MANSFIELD FARM, LAYNETTE ROAD, D178 PROCEED WITH PICK UP AND DROP OFF ON PARAGRAPH 01 TURN LI THE PASSENGERS AND PICK UP THE PASSENGERS RETURN BACK S	DROP OFF K MNCHUNU ST EFT AT ROBO	ORE PON P55 ROAD PASS RAILWAY TRACKING, TURN LEFT AT			
12.3	ALTERNATIVE 3: NYANDEZULU (GUGULETHU) D916 PICKS UP THE PASSENGERS TURI KWAMAFU, NO.1 THINGWANA BRIDGE, MADWALENI, MZINDLE, KWAM	KZPRERC2847353 - 3.3 NYANDEZULU (GUGULETHU) TO PORT SHEPSTONE (AMENDED) ALTERNATIVE 3: NYANDEZULU (GUGULETHU) D916 PICKS UP THE PASSENGERS TURN LEFT OKHALWENI SPORT GROUND, COMMUNITY HALL ESIKHALENI, MZINDLE KWAMAFU, NO.1 THINGWANA BRIDGE, MADWALENI, MZINDLE, KWAMAFU, NO.1 THINGWANA BRIDGE MADWALENI, PICK UP THE PASSENGERS AND DROP OFF KWAMAFU, NO.2 RAILWAY TRACKING TURN RIGHT P55 USING SAME ROUTE STATE ON PARAGRAPH 02 DROP OFF THE PASSENGERS AND				
12.4	KZPRERC2847402 - 3.4 NYANDEZULU (GUGULETHU) TO PORT SHEPSTONE (AMENDED) ALTERNATIVE 4: NYANDEZULU (GUGULETHU) D916 OKHALWENI, PICK THE PASSENGERS MADLALA, NSANGWINI, TURN TO P55 PICK UP AND DROP OFF THE PASSENGERS GO ON WITH NYANDEZULU, BOMELA, KWATATA, ASSEMBLE OF GOD, SANGWENI, PICK UP AND DROP OFF THE PASSENGERS CROSS IZOTSHA ROBOTS PROCEED WITH P55, FOSI DROP OFF AND PICK UP PASSENGERS SOUTH COAST MALL, TURN LEFT MARINE DRIVE, MYOLA DRIVE IN, MCDONALD FARM, PICK AND DROP OFF PASSENGER NASH GARAGE, BOBOYI RIVER, DROP OFF AND PICK UP ALSO BEACH 02, DAWN VIEW SHIP WRECK, DROP OFF AND PICK UP PASSENGERS HOSPITAL CORNER STREET, MCATHUR STREET REYNOLD STREET, DENNIS SHEPSTONE STREET, QUARRY ROAD CROSS ROBOT AT NELSON MANDELA DRIVE INTO RIDER STREET INTO PORTSHEPSTONE TAXI RANK DROP OFF AND PICK UP THE PASSENGERS RETURN BACK WITH THE SAME ROUTE.					
12.5	KZPRERC2847451 - ALTERNATIVE 5 (AMENDMENT OF ROUTES) 3.5 NYANDEZULU (MBUMBAZI) PICK UP THE PASSENGERS BETANIA SPORT GROUND, BUYANI, MAGWEGWE IZOTSHA STATION, AT THE ROBOTS TURN LEFT JOIN P200 ROAD ZEST STORE APOSTODEN, MEMEZI TURN LEFT PICK UP THE PASSENGERS AND DROP OFF PASS SKOGHIEM, KEEP ON HANNES ELSA NIAMANDT FARM PICK UP AND DROP OFF PASSENGERS GUMEDE FARM, AND TURN BACK TO P200 PROCEED PAS NOWEIGEN CHURCH, PICK UP AND DROP OFF KZT, AT THE ROBOT TURN RIGHT AND JOIN N2 MARBURG PICK UP AND DROP OFF TURN LEFT MANDELA DRIVE BATES PORTNATAL, TJA HOTEL PROCEED AT THE ROBOT TURN LEFT TO PORT SHEPSTONE TAXI RANK BROP OFF AND PICK UP THE PASSENGERS					
12.6	AND RETURN BACK WITH THE SAME ROUTE. KZPRERC2847500 - ALTERNATIVE 6 NYANDEZULU (MBUMBAZI) PICK UP THE PASSENGERS RETURN BACK TO P55, PASS NYANDEZULU SANGWENI, BETANIA SPORT GROUND BUYANI MAGWEGWE PICK UP AND DROP OFF PASSENGERS IZOTSHA STATION AT THE ROBOT TURN LEFT JOIN D440, PASS VAN ROOYEN, HOUSE TIMBER, PICK UP AND DROP OFF TOM RIVER SMEAD, FARM KEEP ON CROSS FREE WAY ABOVE HILLBILLION HOTEL DROP OFF AND PICK UP ESAYIDI FET COLLEGE DROP OFF AND PICK UP AT THE ROBOT TURN LEFT JOIN MARINE DRIVE R620 DROP OFF AND PICK UP PASSENGERS BOBOYI RIVER OSLO BEACH NO.1, OSLO BEACH NO.2 DAWN VIEW SHIP WRECKM PORT SHEPSTONE HOSPITAL CORNER STREET QUARRY ROAD CROSS ROBOTS AT NELSON MANDELA DRIVE RIDER STREET INTO PORT SHEPSTONE TAXI ASSOCIATION TAXI RANK DROP OFF PASSENGERS AND PICK UP RETURN BACK WITH THE SAME ROUTE.					
12.7	KZPRERC2847549 - NYANDEZULU TO PORT SHEPSTONE (AMENDED) NYANDEZULU TAXI RANK PICK UP THE PASSENGERS, TURN RIGHT DAFELENI STORE ROAD A442, MAPHUMULO, NKOMO PICK UP AND DROP OFF THE PASSENGERS. DLANGENI ESIKHALENI, NDUMENI FARM TURN OFF DIP TANK, WESELI, BHULUNGA, THAFENI KWAHLONGWANA, BHEQU, BRIDGE PICK UP AND DROP OFF INSINGIZI SCHOOL D1055 BACK TO P55 PROCEED TO PORT SHEPSTONE DROP OFF THE PASSENGERS AND PICK UP RETURN BACK WITH SAME					
46.5						
12.8	KZPRERC2847598 - NYANDEZULU TO MARGATE (AMENDED) ALTERNATIVE 1: NYANDEZULU (OHLANGENI) BOUNDARIES PICK UP AND DROP OFF THE PASSENGERS EZIMANGWENI, MAVUNDLA SCHOOL PICK UP AND DROP OFF THE PASSENGERS TURN SHELEMBE KLUSNERS FARM, STANDPIPE, MSIKABA A2410, DROP OFF AND PICK UP PASSINGERS SANGWENI TAXI RANK, BETHANI SPORT GROUND, BUYANI CROSS ROBOTS P55, FOSI SHELLY BEACH BUS STOP DROP OFF AND PICK UP THE PASSENGERS RETURN RIGHT AND JOIN MARINE DRIVE R620 DROP OFF AND PICK UP PASSENGERS, UNION MOTORS, DROP OFF AND PICK UP THE PASSENGERS RETURN RIGHT PASSENGERS FEDERATED TIMBERS, MANABA DROP OFF AND PICK UP PASSENGERS LUCKY LOMATI, MIDAS INTO MARINE DRIVE DROP OFF AND PICK UP PASSENGERS MARINE DRIVE AND ARASMUS ROAD INTO R620,TO MARGATE TAXI DROP OFF AND PICK UP PASSENGERS RETURN BACK WITH SAME ROUTE.					
12.9	KZPRERC2847647 - NYANDEZULU (SANGWENI) TO MARGATE (AMEND ALTERNATIVE 2: NYANDEZULU (SANGWENI) TAXI RANK TURN LEFT TO ROAD D1014, M RIVER BOUNDARY TURN BACK AROUND TO P55 TOWARDS MARGATE PASSENGERS.	ZOTHO PICK				

		transport Department: Transport Province of KwaZulu-N	latal	GAZETTE LGKZNG28-2021-NOV REGION: ALL
12.10	ALTERNATIVE 3: NYANDEZULU (M SANGWENI, BET CROSS ROBOTS RIGHT AND JOIN PASSENGERS S PICK UP PASSEI GO STRAIGHT T	/IBUMBAZI) PICK UP AND DROP C HANI SPORT GROUND PICK UP A S, SOUTH COAST MALL DROP OFI I MARINE DRIVE R620 DROP OFF T. MIKES R620, UVONGO BUS ST NGERS AT THE ROBOTS TURN RI	FF PASSENGERS TURN RIGHT JOIN P55 PAS ND DROP OFF PASSENGERS, BUYANI, MAGY F AND PICK UP PASSENGERS, SHELLY BEAC AND PICK UP PASSENGERS AT DICK AND PA OP DROP OFF AND PICK UP PASSENGERS, D IGHT JOIN R33 MASINENGE DROP OFF AND P K UP PASSENGERS AT MARGATE TAXI RANK	SS NYANDEZULU PICK UP AND DROP OFF PASSENGERS WEGWE, IZOTSHA STATION PICK UP AND DROP OFF P55 H DROP OFF PICK UP PASSENGERS, BUS STOP TURN IV, UNION MOTORS DROP OFF AND PICK UP JOUGLAS MITCHEL, SPORT BIRD PARK DROP OFF AND PICK UP PASSENGER, RETURN BACK TO R33 JOIN R620 RETURN BACK USING THE SAME ROUTE DROP OFF AND
12.11	ALTERNATIVE 4: NYANDEZULU (E DROP OFF PASS PASS DROP OFF DROP OFF AND BUS STOP, DOU PICK UP PASSEI TURN RIGHT INT	ESIGQOKWENI) PICK UP AND DRC SENGERS BOMELA CHURCH, FAI PASSENGERS IZOTSHA ROBOT PICK UP PASSENGERS SHELLY GLAS MITCHEL, BIRD PARK, FED NGERS MIDAS, TURN LEFT AT RC O UPLAND ROAD DROP OFF PAS	OP OFF PASSENGERS CRECHE MACHI TURN TH MISSION, KWATATA, PASS SANGWENI RAI S, KWAFOSI DROP OFF AND PICK UP PASSEI 3EACH BUS STOP, UNION MOTORS, ST. MITC ERATED TIMBERS, DROP OFF AND PICK UP F BOT INTO MARINE DRIVE,DROP OFF AND PIC	RIGHT INTO P55 NYANDEZULU KWANTAKA, PICK UP AND NK, PASS BETANIA SPORT GROUND, KLUSNER FARM NGERS SOUTH COAST MALL JOIN MARINE DRIVE R620, HEL, DROP OFF AND PICK UP PASSENGERS UVONGO PASSENGERS MANABA, LUCKY LOMATI, DROP OFF AND CK UP PASSENGER MARGATE HOTEL, MARGATE SANDS, O ERASMAS ROAD DROP OFF AT SAPS AND TURN LEFT 'H THE SAME ROUTE.

		transport Department: Transport		GAZETTE LGKZNG28-2021-NOV REGION: ALL	
	Alteritating Statis	Province of KwaZulu-Natal			
1) 3)	Applicant: ZD M ID NO. 9509106		2) 4)	Gazette Number: LGKZNG28-2021-NOV Applicant Address: PO BOX 43 IZOTSHA 4230	
5)	Existing Licenc ID NO. NOT APP	e Holder: NOT APPLICABLE °LICABLE	6)	Existing Licence Holder Address: NOT APPLICABLE	
7)	Type of applica	tion: ADD AUTHORISATIONS/ROUTES	8)	Operating Licence Number: LGKZN1003001263	
9)	Vehicle Type: N	IINIBUS	10)	1 X 15 (SEATED) + 0 (STANDING)	
11)	Region: UGU-O	GWINI			
12.1	NYANDEZULU (NORTON FARM LEFT IZOTSHA I	KWANTAKA, BOMELA CHURCH, KWATATA STO	NI, PICK UP AND DRO RE, MDLUNGWANA, TURN LEFT MANDEL	IP OFF THE PASSENGERS MADLALA, TURN RIGHT INTO P55 SANGWENI RANK, BETANIA, SPORT GROUND, KISMER FARM, TURN) ORIVE BATES, PORT NATAL, TAJ HOTEL, TURN LEFT ROBOT AND	
12.2	ALTERNATIVE 2 NYANDEZULU (I PLANGWENI, M PROCEED WITH	MBUMBAZI) TURN RIGHT JOIN P55 ROAD PICK L ATHANGE, MANSFIELD FARM, LAYNETTE ROAD	JP AND DROP OFF KE , D178 MNCHUNU ST URN LEFT AT ROBOT	D) EEP ON P55 ROAD PASS RAILWAY TRACKING, TURN LEFT AT DRE, PICK UP AND DROP OFF NORTON FARM, NYANDEZULU OR RIDER STREET TO PORT SHEPSTONE TAXI RANK DROP OFF	
12.3	KZPRERC2847353 - 3.3 NYANDEZULU (GUGULETHU) TO PORT SHEPSTONE (AMENDED) ALTERNATIVE 3: NYANDEZULU (GUGULETHU) D916 PICKS UP THE PASSENGERS TURN LEFT OKHALWENI SPORT GROUND, COMMUNITY HALL ESIKHALENI, MZINDLE KWAMAFU, NO.1 THINGWANA BRIDGE, MADWALENI, MZINDLE, KWAMAFU, NO.1 THINGWANA BRIDGE MADWALENI, PICK UP THE PASSENGERS AND DROP OFF KWAMAFU, NO.2 RAILWAY TRACKING TURN RIGHT P55 USING SAME ROUTE STATE ON PARAGRAPH 02 DROP OFF THE PASSENGERS AND PICK UP RETURN BACK IN THE SAME ROUTE WITH THE PASSENGERS.				
12.4	KZPRERC2847402 - 3.4 NYANDEZULU (GUGULETHU) TO PORT SHEPSTONE (AMENDED) ALTERNATIVE 4: NYANDEZULU (GUGULETHU) D916 OKHALWENI, PICK THE PASSENGERS MADLALA, NSANGWINI, TURN TO P55 PICK UP AND DROP OFF THE PASSENGERS GO ON WITH NYANDEZULU, BOMELA, KWATATA, ASSEMBLE OF GOD, SANGWENI, PICK UP AND DROP OFF THE PASSENGERS CROSS IZOTSHA ROBOTS PROCEED WITH P55, FOSI DROP OFF AND PICK UP PASSENGERS SOUTH COAST MALL, TURN LEFT MARINE DRIVE, MYOLA DRIVE IN, MCDONALD FARM, PICK AND DROP OFF PASSENGER NASH GARAGE, BOBOYI RIVER, DROP OFF AND PICK UP ALSO BEACH 02, DAWN VIEW SHIP WRECK, DROP OFF AND PICK UP PASSENGERS HOSPITAL CORNER STREET, MCATHUR STREET REYNOLD STREET, DENNIS SHEPSTONE STREET, QUARRY ROAD CROSS ROBOT AT NELSON MANDELA DRIVE INTO RIDER STREET INTO PORTSHEPSTONE TAXI RANK DROP OFF AND PICK UP THE PASSENGERS RETURN BACK WITH THE SAME ROUTE.				
12.5	3.5 NYANDEZUL LEFT JOIN P200 HANNES ELSA M CHURCH, PICK BATES PORTNA	RÒAD ZEST ŚTORE APOSTODEN, MEMEZI TUR NAMANDT FARM PICK UP AND DROP OFF PASS UP AND DROP OFF KZT, AT THE ROBOT TURN F	ANIA SPORT GROUN IN LEFT PICK UP THE ENGERS GUMEDE F, RIGHT AND JOIN N2 N	D, BUYANI, MAGWEGWE IZOTSHA STATION, AT THE ROBOTS TURN PASSENGERS AND DROP OFF PASS SKOGHIEM, KEEP ON RAM, AND TURN BACK TO P200 PROCEED PAS NOWEIGEN IARBURG PICK UP AND DROP OFF TURN LEFT MANDELA DRIVE EPSTONE TAXI RANK DROP OFF AND PICK UP THE PASSENGERS	
12.6	AND RETURN BACK WITH THE SAME ROUTE. KZPRERC2847500 - ALTERNATIVE 6 NYANDEZULU (MBUMBAZI) PICK UP THE PASSENGERS RETURN BACK TO P55, PASS NYANDEZULU SANGWENI, BETANIA SPORT GROUND BUYANI MAGWEGWE PICK UP AND DROP OFF PASSENGERS IZOTSHA STATION AT THE ROBOT TURN LEFT JOIN D440, PASS VAN ROOYEN, HOUSE TIMBER, PICK UP AND DROP OFF TOM RIVER SMEAD, FARM KEEP ON CROSS FREE WAY ABOVE HILLBILLION HOTEL DROP OFF AND PICK UP ESAYIDI FET COLLEGE DROP OFF AND PICK UP AT THE ROBOT TURN LEFT JOIN MARINE DRIVE R620 DROP OFF AND PICK UP PASSENASH GARAGE, DROP OFF AND PICK UP PASSENGERS BOBOYI RIVER OSLO BEACH NO.1, OSLO BEACH NO.2 DAWN VIEW SHIP WRECKM PORT SHEPSTONE HOSPITAL CORNER STREET QUARRY ROAD CROSS ROBOTS AT NELSON MANDELA DRIVE RIDER STREET INTO PORT SHEPSTONE TAXI ASSOCIATION TAXI RANK DROP OFF PASSENGERS AND PICK UP RETURN BACK WITH THE SAME ROUTE.				
12.7	NYANDEZULU T PASSENGERS.		IGHT DAFELENI STOP	RE ROAD A442, MAPHUMULO, NKOMO PICK UP AND DROP OFF THE THAFENI KWAHLONGWANA, BHEQU, BRIDGE PICK UP AND DROP	
				OFF THE PASSENGERS AND PICK UP RETURN BACK WITH SAME	
12.8	KZPRERC2847598 - NYANDEZULU TO MARGATE (AMENDED) ALTERNATIVE 1: NYANDEZULU (OHLANGENI) BOUNDARIES PICK UP AND DROP OFF THE PASSENGERS EZIMANGWENI, MAVUNDLA SCHOOL PICK UP AND DROP OFF THE PASSENGERS TURN SHELEMBE KLUSNERS FARM, STANDPIPE, MSIKABA A2410, DROP OFF AND PICK UP PASSINGERS SANGWENI TAXI RANK, BETHANI SPORT GROUND, BUYANI CROSS ROBOTS P55, FOSI SHELLY BEACH BUS STOP DROP OFF AND PICK UP THE PASSENGERS RETURN RIGHT AND JOIN MARINE DRIVE R620 DROP OFF AND PICK UP PASSENGERS, UNION MOTORS, DROP OFF AND PICK UP ST. MIKES DROP OFF AND PICK UP PASSENGERS FEDERATED TIMBERS, MANABA DROP OFF AND PICK UP PASSENGERS LUCKY LOMATI, MIDAS INTO MARINE DRIVE DROP OFF AND PICK UP PASSENGERS MARINE DRIVE AND ARASMUS ROAD INTO R620, TO MARGATE TAXI DROP OFF AND PICK UP PASSENGERS RETURN BACK WITH SAME ROUTE.				
12.9	ALTERNATIVE 2 NYANDEZULU (3	SANGWENI) TAXI RANK TURN LEFT TO ROAD D	1014, MZOTHO PICK (JP, ZULU GUMBI, MTOLO PICK UP, NKOSI NDWALANE, IZOTSHA P OFF PASSENGERS, RETURN BACK WITH SAME ROUTE WITH	

		transport Department: Transport Province of KwaZulu-N	Action Action Action Content of C
12.10	ALTERNATIVE 3: NYANDEZULU (M SANGWENI, BET CROSS ROBOTS RIGHT AND JOIN PASSENGERS S PICK UP PASSEI GO STRAIGHT T	BUMBAZI) PICK UP AND DROP O HANI SPORT GROUND PICK UP A S, SOUTH COAST MALL DROP OFF I MARINE DRIVE R620 DROP OFF T. MIKES R620, UVONGO BUS ST MGERS AT THE ROBOTS TURN RI	FF PASSENGERS TURN RIGHT JOIN P55 PASS NYANDEZULU PICK UP AND DROP OFF PASSENGERS ND DROP OFF PASSENGERS, BUYANI, MAGWEGWE, IZOTSHA STATION PICK UP AND DROP OFF P55 AND PICK UP PASSENGERS, SHELLY BEACH DROP OFF PICK UP PASSENGERS, BUS STOP TURN AND PICK UP PASSENGERS AT PICK AND PAY. UNION MOTORS DROP OFF AND PICK UP OP DROP OFF AND PICK UP PASSENGERS, DOUGLAS MITCHEL, SPORT BIRD PARK DROP OFF AND GHT JOIN R33 MASINENGE DROP OFF AND PICK UP PASSENGER, RETURN BACK TO R33 JOIN R620 (UP PASSENGERS AT MARGATE TAXI RANK RETURN BACK USING THE SAME ROUTE DROP OFF AND
12.11	ALTERNATIVE 4: NYANDEZULU (E DROP OFF PASS PASS DROP OFF DROP OFF AND BUS STOP, DOU PICK UP PASSEI TURN RIGHT INT	SIGQOKWENI) PICK UP AND DRC SENGERS BOMELA CHURCH, FAIT PASSENGERS IZOTSHA ROBOT PICK UP PASSENGERS SHELLY GLAS MITCHEL, BIRD PARK, FEDI NGERS MIDAS, TURN LEFT AT RC TO UPLAND ROAD DROP OFF PAS	I) TO MARGATE (AMENDED) DP OFF PASSENGERS CRECHE MACHI TURN RIGHT INTO P55 NYANDEZULU KWANTAKA, PICK UP AND TH MISSION, KWATATA, PASS SANGWENI RANK, PASS BETANIA SPORT GROUND, KLUSNER FARM S, KWAFOSI DROP OFF AND PICK UP PASSENGERS SOUTH COAST MALL JOIN MARINE DRIVE R620, IEACH BUS STOP, UNION MOTORS, ST. MITCHEL, DROP OFF AND PICK UP PASSENGERS UVONGO ERATED TIMBERS, DROP OFF AND PICK UP PASSENGERS MANABA, LUCKY LOMATI, DROP OFF AND IBOT INTO MARINE DRIVE,DROP OFF AND PICK UP PASSENGER MARGATE HOTEL, MARGATE SANDS, ISENGERS PAVELLION AND TURN RIGHT INTO ERASMAS ROAD DROP OFF AT SAPS AND TURN LEFT D PICK UP PASSENGERS RETURN BACK WITH THE SAME ROUTE.

	transport Department: Transport Province of KwaZulu-Natal		GAZETTE LGKZNG28-2021-NOV REGION: ALL		
1)	Application Number: APP0124973	2)	Gazette Number: LGKZNG28-2021-NOV		
3)	Applicant: MH MADWE ID NO. 5908085806080 Association: NYANDEZULU TAXI ASSOCIATION	4)	Applicant Address: P O BOX 43 IZOTSHA		
5)	Existing Licence Holder: NOT APPLICABLE ID NO. NOT APPLICABLE	6)	4242 Existing Licence Holder Address: NOT APPLICABLE		
7)	Type of application: ADD AUTHORISATIONS/ROUTES	8)	Operating Licence Number: LGKZN1003000425		
9) 11)	Vehicle Type: MINIBUS Region: UGU-OGWINI	10)	1 X 15 (SEATED) + 0 (STANDING)		
12.1	KZPRERC2847255 - 3.1. NYANDEZULU (GUGULETHU) TO PORT SHEPS' NYANDEZULU (GUGULETHU) D916, TURN RIGHT TO OKHAKWENI, PICK NORTON FARM, KWANTAKA, BOMELA CHURCH, KWATATA STORE, MD LEFT IZOTSHA ROBOTS, TURN RIGHT JOIN N2 MARBURG AND TURN LI RIGHT INTO PORT SHEPSTONE RANK DROP OFF AND PICK UP RETUR	UP AND DRO LUNGWANA, EFT MANDEL	DP OFF THE PASSENGERS MADLALA, TURN RIGHT INTO P55 SANGWENI RANK, BETANIA, SPORT GROUND, KISMER FARM, TURN A DRIVE BATES, PORT NATAL, TAJ HOTEL, TURN LEFT ROBOT AND		
12.2	KZPRERC2847304 - 3.2 NYANDEZULU (MBUMBAZI) TO PORT SHEPSTOI ALTERNATIVE 2: NYANDEZULU (MBUMBAZI) TURN RIGHT JOIN P55 ROAD PICK UP AND PLANGWENI, MATHANGE, MANSFIELD FARM, LAYNETTE ROAD, D178 M PROCEED WITH PICK UP AND DROP OFF ON PARAGRAPH 01 TURN LE THE PASSENGERS AND PICK UP THE PASSENGERS RETURN BACK SA	DROP OFF KI INCHUNU ST FT AT ROBO	EEP ON P55 ROAD PASS RAILWAY TRACKING, TURN LEFT AT ORE, PICK UP AND DROP OFF NORTON FARM, NYANDEZULU		
12.3	KZPRERC2847353 - 3.3 NYANDEZULU (GUGULETHU) TO PORT SHEPSTONE (AMENDED) ALTERNATIVE 3: NYANDEZULU (GUGULETHU) D916 PICKS UP THE PASSENGERS TURN LEFT OKHALWENI SPORT GROUND, COMMUNITY HALL ESIKHALENI, MZINDLE KWAMAFU, NO.1 THINGWANA BRIDGE, MADWALENI, MZINDLE, KWAMAFU, NO.1 THINGWANA BRIDGE MADWALENI, PICK UP THE PASSENGERS AND DROP OFF KWAMAFU, NO.2 RAILWAY TRACKING TURN RIGHT P55 USING SAME ROUTE STATE ON PARAGRAPH 02 DROP OFF THE PASSENGERS AND PICK UP RETURN BACK IN THE SAME ROUTE WITH THE PASSENGERS.				
12.4	KZPRERC2847402 - 3.4 NYANDEZULU (GUGULETHU) TO PORT SHEPSTONE (AMENDED) ALTERNATIVE 4: NYANDEZULU (GUGULETHU) D916 OKHALWENI, PICK THE PASSENGERS MADLALA, NSANGWINI, TURN TO P55 PICK UP AND DROP OFF THE PASSENGERS GO ON WITH NYANDEZULU, BOMELA, KWATATA, ASSEMBLE OF GOD, SANGWENI, PICK UP AND DROP OFF THE PASSENGERS CROSS IZOTSHA ROBOTS PROCEED WITH P55, FOSI DROP OFF AND PICK UP PASSENGERS SOUTH COAST MALL, TURN LEFT MARINE DRIVE, MYOLA DRIVE IN, MCDONALD FARM, PICK AND DROP OFF PASSENGERS NASH GARAGE, BOBOYI RIVER, DROP OFF AND PICK UP ALSO BEACH 02, DAWN VIEW SHIP WRECK, DROP OFF AND PICK UP PASSENGERS HOSPITAL CORNER STREET, MCATHUR STREET REYNOLD STREET, DENNIS SHEPSTONE STREET, QUARRY ROAD CROSS ROBOT AT NELSON MANDELA DRIVE INTO RIDER STREET INTO PORTSHEPSTONE TAXI RANK DROP OFF AND PICK UP THE PASSENGERS RETURN BACK WITH THE SAME ROUTE.				
12.5	KZPRERC2847451 - ALTERNATIVE 5 (AMENDMENT OF ROUTES) 3.5 NYANDEZULU (MBUMBAZI) PICK UP THE PASSENGERS BETANIA SPORT GROUND, BUYANI, MAGWEGWE IZOTSHA STATION, AT THE ROBOTS TURN LEFT JOIN P200 ROAD ZEST STORE APOSTODEN, MEMEZI TURN LEFT PICK UP THE PASSENGERS AND DROP OFF PASS SKOGHIEM, KEEP ON HANNES ELSA NIAMANDT FARM PICK UP AND DROP OFF PASSENGERS GUMEDE FARM, AND TURN BACK TO P200 PROCEED PAS NOWEIGEN CHURCH, PICK UP AND DROP OFF KZT, AT THE ROBOT TURN RIGHT AND JOIN N2 MARBURG PICK UP AND DROP OFF FAND LEFT MANDELA DRIVE BATES PORTNATAL, TAJ HOTEL PROCEED AT THE ROBOT TURN LEFT TO PORT SHEPSTONE TAXI RANK DROP OFF AND PICK UP THE PASSENGERS				
12.6	AND RETURN BACK WITH THE SAME ROUTE. KZPRERC2847500 - ALTERNATIVE 6 NYANDEZULU (MBUMBAZI) PICK UP THE PASSENGERS RETURN BACK TO P55, PASS NYANDEZULU SANGWENI, BETANIA SPORT GROUND BUYANI MAGWEGWE PICK UP AND DROP OFF PASSENGERS IZOTSHA STATION AT THE ROBOT TURN LEFT JOIN D440, PASS VAN ROOYEN, HOUSE TIMBER, PICK UP AND DROP OFF TOM RIVER SMEAD, FARM KEEP ON CROSS FREE WAY ABOVE HILLBILLION HOTEL DROP OFF AND PICK UP ESAYIDI FET COLLEGE DROP OFF AND PICK UP AT THE ROBOT TURN LEFT JOIN MARINE DRIVE R620 DROP OFF AND PICK UP PASSENGERS BOBOYI RIVER OSLO BEACH NO.1, OSLO BEACH NO.2 DAWN VIEW SHIP WRECKM PORT SHEPSTONE HOSPITAL CORNER STREET QUARRY ROAD CROSS ROBOTS AT NELSON MANDELA DRIVE RIDER STREET INTO PORT SHEPSTONE TAXI ASSOCIATION TAXI RANK DROP OFF PASSENGERS AND PICK UP RETURN BACK WITH THE SAME ROUTE.				
12.7	KZPRERC2847549 - NYANDEZULU TO PORT SHEPSTONE (AMENDED) NYANDEZULU TAXI RANK PICK UP THE PASSENGERS, TURN RIGHT DAFELENI STORE ROAD A442, MAPHUMULO, NKOMO PICK UP AND DROP OFF THE PASSENGERS. DLANGENI ESIKHALENI, NDUMENI FARM TURN OFF DIP TANK, WESELI, BHULUNGA, THAFENI KWAHLONGWANA, BHEQU, BRIDGE PICK UP AND DROP OFF INSINGIZI SCHOOL D1055 BACK TO P55 PROCEED TO PORT SHEPSTONE DROP OFF THE PASSENGERS AND PICK UP RETURN BACK WITH SAME				
12.8	ROUTE. KZPRERC2847598 - NYANDEZULU TO MARGATE (AMENDED)				
	KZPRERC2847598 - NYANDEZULU TO MARGATE (AMENDED) ALTERNATIVE 1: NYANDEZULU (OHLANGENI) BOUNDARIES PICK UP AND DROP OFF THE PASSENGERS EZIMANGWENI, MAVUNDLA SCHOOL PICK UP AND DROP OFF THE PASSENGERS TURN SHELEMBE KLUSNERS FARM, STANDPIPE, MSIKABA A2410, DROP OFF AND PICK UP PASSINGERS SANGWENI TAXI RANK, BETHANI SPORT GROUND, BUYANI CROSS ROBOTS P55, FOSI SHELLY BEACH BUS STOP DROP OFF AND PICK UP THE PASSENGERS RETURN RIGHT AND JOIN MARINE DRIVE R620 DROP OFF AND PICK UP PASSENGERS, UNION MOTORS, DROP OFF AND PICK UP THE PASSENGERS RETURN DICK UP PASSENGERS FEDERATED TIMBERS, MANABA DROP OFF AND PICK UP PASSENGERS LUCKY LOMATI, MIDAS INTO MARINE DRIVE DROP OFF AND PICK UP PASSENGERS MARINE DRIVE AND ARASMUS ROAD INTO R620,TO MARGATE TAXI DROP OFF AND PICK UP PASSENGERS RETURN BACK WITH SAME ROUTE.				
12.9	KZPRERC2847647 - NYANDEZULU (SANGWENI) TO MARGATE (AMENDE ALTERNATIVE 2: NYANDEZULU (SANGWENI) TAXI RANK TURN LEFT TO ROAD D1014, MZ RIVER BOUNDARY TURN BACK AROUND TO P55 TOWARDS MARGATE PASSENGERS.	ZOTHO PICK			

		transport Department: Transport Province of KwaZulu-N	L	GAZETTE _GKZNG28-2021-NOV REGION: ALL
12.10	ALTERNATIVE 3: NYANDEZULU (M SANGWENI, BET CROSS ROBOTS RIGHT AND JOIN PASSENGERS S PICK UP PASSEI GO STRAIGHT T	BUMBAZI) PICK UP AND DROP O HANI SPORT GROUND PICK UP A S, SOUTH COAST MALL DROP OFF I MARINE DRIVE R620 DROP OFF T. MIKES R620, UVONGO BUS ST MGERS AT THE ROBOTS TURN RI	FF PASSENGERS TURN RIGHT JOIN P55 PASS NYANDEZI ND DROP OFF PASSENGERS, BUYANI, MAGWEGWE, IZO F AND PICK UP PASSENGERS, SHELLY BEACH DROP OFF AND PICK UP PASSENGERS AT PICK AND PAY, UNION M OP DROP OFF AND PICK UP PASSENGERS, DOUGLAS MII GHT JOIN R33 MASINENGE DROP OFF AND PICK UP PASS (UP PASSENGERS AT MARGATE TAXI RANK RETURN BA	TSHA STATION PICK UP AND DROP OFF P55 PICK UP PASSENGERS, BUS STOP TURN OTORS DROP OFF AND PICK UP TCHEL, SPORT BIRD PARK DROP OFF AND SENGER, RETURN BACK TO R33 JOIN R620
12.11	ALTERNATIVE 4: NYANDEZULU (E DROP OFF PASS PASS DROP OFF DROP OFF AND BUS STOP, DOU PICK UP PASSEI TURN RIGHT INT	SIGQOKWENI) PICK UP AND DRC SENGERS BOMELA CHURCH, FAIT PASSENGERS IZOTSHA ROBOT PICK UP PASSENGERS SHELLY GLAS MITCHEL, BIRD PARK, FEDI NGERS MIDAS, TURN LEFT AT RC TO UPLAND ROAD DROP OFF PAS	II) TO MARGATE (AMENDED) JP OFF PASSENGERS CRECHE MACHI TURN RIGHT INTO ITH MISSION, KWATATA, PASS SANGWENI RANK, PASS BE S, KWAFOSI DROP OFF AND PICK UP PASSENGERS SOUT SEACH BUS STOP, UNION MOTORS, ST. MITCHEL, DROP C ERATED TIMBERS, DROP OFF AND PICK UP PASSENGERS 3BOT INTO MARINE DRIVE, DROP OFF AND PICK UP PASSEN SENGERS PAVELLION AND TURN RIGHT INTO ERASMAS D PICK UP PASSENGERS RETURN BACK WITH THE SAME	TANIA SPORT GROUND, KLUSNER FARM TH COAST MALL JOIN MARINE DRIVE R620, DFF AND PICK UP PASSENGERS UVONGO S MANABA, LUCKY LOMATI, DROP OFF AND ENGER MARGATE HOTEL, MARGATE SANDS, ROAD DROP OFF AT SAPS AND TURN LEFT

	transport Department: Transport Province of KwaZulu-Natal		GAZETTE LGKZNG28-2021-NOV REGION: ALL		
1)	Application Number: APP0124975	2)	Gazette Number: LGKZNG28-2021-NOV		
3)	Applicant: MH MADWE ID NO. 5908085806080 Association: NYANDEZULU TAXI ASSOCIATION	4)	Applicant Address: P O BOX 43 IZOTSHA		
5)	Existing Licence Holder: NOT APPLICABLE ID NO. NOT APPLICABLE	6)	4242 Existing Licence Holder Address: NOT APPLICABLE		
7)	Type of application: ADD AUTHORISATIONS/ROUTES	8)	Operating Licence Number: LGKZN1003001316		
, 9) 11)	Vehicle Type: MINIBUS Region: UGU-OGWINI	10)	1 X 15 (SEATED) + 0 (STANDING)		
12.1	KZPRERC2847255 - 3.1. NYANDEZULU (GUGULETHU) TO PORT SHEPST NYANDEZULU (GUGULETHU) D916, TURN RIGHT TO OKHAKWENI, PICK NORTON FARM, KWANTAKA, BOMELA CHURCH, KWATATA STORE, MDI LEFT IZOTSHA ROBOTS, TURN RIGHT JOIN N2 MARBURG AND TURN LÉ RIGHT INTO PORT SHEPSTONE RANK DROP OFF AND PICK UP RETURI	UP AND DRO LUNGWANA, EFT MANDEL)P ÓFF THE PASSENGERS MADLALA, TURN RIGHT INTO P55 SANGWENI RANK, BETANIA, SPORT GROUND, KISMER FARM, TURN A DRIVE BATES, PORT NATAL, TAJ HOTEL, TURN LEFT ROBOT AND		
12.2	KZPRERC2847304 - 3.2 NYANDEZULU (MBUMBAZI) TO PORT SHEPSTON ALTERNATIVE 2: NYANDEZULU (MBUMBAZI) TURN RIGHT JOIN P55 ROAD PICK UP AND I PLANGWENI, MATHANGE, MANSFIELD FARM, LAYNETTE ROAD, D178 M PROCEED WITH PICK UP AND DROP OFF ON PARAGRAPH 01 TURN LEI THE PASSENGERS AND PICK UP THE PASSENGERS RETURN BACK SA	NE (AMENDE DROP OFF KI INCHUNU ST FT AT ROBO	D) EEP ON P55 ROAD PASS RAILWAY TRACKING, TURN LEFT AT ORE, PICK UP AND DROP OFF NORTON FARM, NYANDEZULU		
12.3	KZPRERC2847353 - 3.3 NYANDEZULU (GUGULETHU) TO PORT SHEPSTONE (AMENDED) ALTERNATIVE 3: NYANDEZULU (GUGULETHU) D916 PICKS UP THE PASSENGERS TURN LEFT OKHALWENI SPORT GROUND, COMMUNITY HALL ESIKHALENI, MZINDLE KWAMAFU, NO.1 THINGWANA BRIDGE, MADWALENI, MZINDLE, KWAMAFU, NO.1 THINGWANA BRIDGE MADWALENI, PICK UP THE PASSENGERS AND DROP OFF KWAMAFU, NO.2 RAILWAY TRACKING TURN RIGHT P55 USING SAME ROUTE STATE ON PARAGRAPH 02 DROP OFF THE PASSENGERS AND PICK UP RETURN BACK IN THE SAME ROUTE WITH THE PASSENGERS.				
12.4	KZPRERC2847402 - 3.4 NYANDEZULU (GUGULETHU) TO PORT SHEPSTONE (AMENDED) ALTERNATIVE 4: NYANDEZULU (GUGULETHU) D916 OKHALWENI, PICK THE PASSENGERS MADLALA, NSANGWINI, TURN TO P55 PICK UP AND DROP OFF THE PASSENGERS GO ON WITH NYANDEZULU, BOMELA, KWATATA, ASSEMBLE OF GOD, SANGWENI, PICK UP AND DROP OFF THE PASSENGERS CROSS IZOTSHA ROBOTS PROCEED WITH P55, FOSI DROP OFF AND PICK UP PASSENGERS SOUTH COAST MALL, TURN LEFT MARINE DRIVE, MYOLA DRIVE IN, MCDONALD FARM, PICK AND DROP OFF PASSENGERS NASH GARAGE, BOBOYI RIVER, DROP OFF AND PICK UP ALSO BEACH 02, DAWN VIEW SHIP WRECK, DROP OFF AND PICK UP PASSENGERS HOSPITAL CORNER STREET, MCATHUR STREET REYNOLD STREET, DENNIS SHEPSTONE STREET, QUARRY ROAD CROSS ROBOT AT NELSON MANDELA DRIVE INTO RIDER STREET INTO PORTSHEPSTONE TAXI RANK DROP OFF AND PICK UP THE PASSENGERS RETURN BACK WITH THE SAME ROUTE.				
12.5	KZPRERC2847451 - ALTERNATIVE 5 (AMENDMENT OF ROUTES) 3.5 NYANDEZULU (MBUMBAZI) PICK UP THE PASSENGERS BETANIA SPORT GROUND, BUYANI, MAGWEGWE IZOTSHA STATION, AT THE ROBOTS TURN LEFT JOIN P200 ROAD ZEST STORE APOSTODEN. MEMEZI TURN LEFT PICK UP THE PASSENGERS AND DROP OFF PASS SKOGHIEM, KEEP ON HANNES ELSA NIAMANDT FARM PICK UP AND DROP OFF PASSENGERS GUMEDE FARM, AND TURN BACK TO P200 PROCEED PAS NOWEIGEN CHURCH, PICK UP AND DROP OFF KZT, AT THE ROBOT TURN RIGHT AND JOIN NZ MARBURG PICK UP AND DROP OFF TURN LEFT MANDELA DRIVE BATES PORTNATAL. TJA HOTEL PROCEED AT THE ROBOT TURN LEFT TO PORT SHEPSTONE TAXI RANK BROP OFF AND PICK UP THE PASSENGERS				
12.6	AND RETURN BACK WITH THE SAME ROUTE. KZPRERC2847500 - ALTERNATIVE 6 NYANDEZULU (MBUMBAZI) PICK UP THE PASSENGERS RETURN BACK TO P55, PASS NYANDEZULU SANGWENI, BETANIA SPORT GROUND BUYANI MAGWEGWE PICK UP AND DROP OFF PASSENGERS IZOTSHA STATION AT THE ROBOT TURN LEFT JOIN D440, PASS VAN ROOYEN, HOUSE TIMBER, PICK UP AND DROP OFF TOM RIVER SMEAD, FARM KEEP ON CROSS FREE WAY ABOVE HILLBILLION HOTEL DROP OFF AND PICK UP ESAYIDI FET COLLEGE DROP OFF AND PICK UP AT THE ROBOT TURN LEFT JOIN MARINE DRIVE R620 DROP OFF AND PICK UP PASSENGERS BOBOYI RIVER OSLO BEACH NO.1, OSLO BEACH NO.2 DAWN VIEW SHIP WRECKM PORT SHEPSTONE HOSPITAL CORNER STREET QUARRY ROAD CROSS ROBOTS AT NELSON MANDELA DRIVE RIDER STREET INTO PORT SHEPSTONE TAXI ASSOCIATION TAXI RANK DROP OFF PASSENGERS AND PICK UP RETURN BACK WITH THE SAME ROUTE.				
12.7	KZPRERC2847549 - NYANDEZULU TO PORT SHEPSTONE (AMENDED) NYANDEZULU TAXI RANK PICK UP THE PASSENGERS, TURN RIGHT DAFELENI STORE ROAD A442, MAPHUMULO, NKOMO PICK UP AND DROP OFF THE PASSENGERS. DLANGENI ESIKHALENI, NDUMENI FARM TURN OFF DIP TANK, WESELI, BHULUNGA, THAFENI KWAHLONGWANA, BHEQU, BRIDGE PICK UP AND DROP OFF INSINGIZI SCHOOL D1055 BACK TO P55 PROCEED TO PORT SHEPSTONE DROP OFF THE PASSENGERS AND PICK UP RETURN BACK WITH SAME				
12.8	ROUTE. KZPRERC2847598 - NYANDEZULU TO MARGATE (AMENDED)				
	KZPRERC2847598 - NYANDEZULU TO MARGATE (AMENDED) ALTERNATIVE 1: NYANDEZULU (OHLANGENI) BOUNDARIES PICK UP AND DROP OFF THE PASSENGERS EZIMANGWENI, MAVUNDLA SCHOOL PICK UP AND DROP OFF THE PASSENGERS TURN SHELEMBE KLUSNERS FARM, STANDPIPE, MSIKABA A2410, DROP OFF AND PICK UP PASSINGERS SANGWENI TAXI RANK, BETHANI SPORT GROUND, BUYANI CROSS ROBOTS P55, FOSI SHELLY BEACH BUS STOP DROP OFF AND PICK UP THE PASSENGERS RETURN RIGHT AND JOIN MARINE DRIVE R620 DROP OFF AND PICK UP PASSENGERS, UNION MOTORS, DROP OFF AND PICK UP THE PASSENGERS RETURN DICK UP PASSENGERS FEDERATED TIMBERS, MANABA DROP OFF AND PICK UP PASSENGERS LUCKY LOMATI, MIDAS INTO MARINE DRIVE DROP OFF AND PICK UP PASSENGERS MARINE DRIVE AND ARASMUS ROAD INTO R620,TO MARGATE TAXI DROP OFF AND PICK UP PASSENGERS RETURN BACK WITH SAME ROUTE.				
12.9	KZPRERC2847647 - NYANDEZULU (SANGWENI) TO MARGATE (AMENDE ALTERNATIVE 2: NYANDEZULU (SANGWENI) TAXI RANK TURN LEFT TO ROAD D1014, MZ RIVER BOUNDARY TURN BACK AROUND TO P55 TOWARDS MARGATE PASSENGERS.	ZOTHO PICK			

		transport Department: Transport Province of KwaZulu-N	L	GAZETTE _GKZNG28-2021-NOV REGION: ALL
12.10	ALTERNATIVE 3: NYANDEZULU (M SANGWENI, BET CROSS ROBOTS RIGHT AND JOIN PASSENGERS S PICK UP PASSEI GO STRAIGHT T	BUMBAZI) PICK UP AND DROP O HANI SPORT GROUND PICK UP A S, SOUTH COAST MALL DROP OFF I MARINE DRIVE R620 DROP OFF T. MIKES R620, UVONGO BUS ST MGERS AT THE ROBOTS TURN RI	FF PASSENGERS TURN RIGHT JOIN P55 PASS NYANDEZI ND DROP OFF PASSENGERS, BUYANI, MAGWEGWE, IZO F AND PICK UP PASSENGERS, SHELLY BEACH DROP OFF AND PICK UP PASSENGERS AT PICK AND PAY, UNION M OP DROP OFF AND PICK UP PASSENGERS, DOUGLAS MII GHT JOIN R33 MASINENGE DROP OFF AND PICK UP PASS (UP PASSENGERS AT MARGATE TAXI RANK RETURN BA	TSHA STATION PICK UP AND DROP OFF P55 PICK UP PASSENGERS, BUS STOP TURN OTORS DROP OFF AND PICK UP TCHEL, SPORT BIRD PARK DROP OFF AND SENGER, RETURN BACK TO R33 JOIN R620
12.11	ALTERNATIVE 4: NYANDEZULU (E DROP OFF PASS PASS DROP OFF DROP OFF AND BUS STOP, DOU PICK UP PASSEI TURN RIGHT INT	SIGQOKWENI) PICK UP AND DRC SENGERS BOMELA CHURCH, FAIT PASSENGERS IZOTSHA ROBOT PICK UP PASSENGERS SHELLY GLAS MITCHEL, BIRD PARK, FEDI NGERS MIDAS, TURN LEFT AT RC TO UPLAND ROAD DROP OFF PAS	II) TO MARGATE (AMENDED) JP OFF PASSENGERS CRECHE MACHI TURN RIGHT INTO ITH MISSION, KWATATA, PASS SANGWENI RANK, PASS BE S, KWAFOSI DROP OFF AND PICK UP PASSENGERS SOUT SEACH BUS STOP, UNION MOTORS, ST. MITCHEL, DROP C ERATED TIMBERS, DROP OFF AND PICK UP PASSENGERS 3BOT INTO MARINE DRIVE, DROP OFF AND PICK UP PASSEN SENGERS PAVELLION AND TURN RIGHT INTO ERASMAS D PICK UP PASSENGERS RETURN BACK WITH THE SAME	TANIA SPORT GROUND, KLUSNER FARM TH COAST MALL JOIN MARINE DRIVE R620, DFF AND PICK UP PASSENGERS UVONGO S MANABA, LUCKY LOMATI, DROP OFF AND ENGER MARGATE HOTEL, MARGATE SANDS, ROAD DROP OFF AT SAPS AND TURN LEFT

		transport Department: Transport		GAZETTE LGKZNG28-2021-NOV REGION: ALL	
	Aller State	Province of KwaZulu-Natal			
1) 3)	Applicant: EM Z ID NO. 6711085		2) 4)	Gazette Number: LGKZNG28-2021-NOV Applicant Address: P.O BOX 42856 PORT SHEPSTONE 4240	
5)	Existing Licenc ID NO. NOT APP	e Holder: NOT APPLICABLE PLICABLE	6)	Existing Licence Holder Address: NOT APPLICABLE	
7)	Type of applica	tion: ADD AUTHORISATIONS/ROUTES	8)	Operating Licence Number: LGKZN1003000872	
9)	Vehicle Type: N		10)	1 X 15 (SEATED) + 0 (STANDING)	
11)	Region: UGU-O	GWINI			
12.1	NYANDEZULU (NORTON FARM LEFT IZOTSHA I	KWANTAKA, BOMELA CHURCH, KWATATA STO	NI, PICK UP AND DRC RE, MDLUNGWANA, S TURN LEFT MANDEL/	IP OFF THE PASSENGERS MADLALA, TURN RIGHT INTO P55 SANGWENI RANK, BETANIA, SPORT GROUND, KISMER FARM, TURN) ORIVE BATES, PORT NATAL, TAJ HOTEL, TURN LEFT ROBOT AND	
12.2	ALTERNATIVE 2 NYANDEZULU (I PLANGWENI, M PROCEED WITH	MBUMBAZI) TURN RIGHT JOIN P55 ROAD PICK U ATHANGE, MANSFIELD FARM, LAYNETTE ROAD,	IP AND DROP OFF KE D178 MNCHUNU STO JRN LEFT AT ROBOT	D) EEP ON P55 ROAD PASS RAILWAY TRACKING, TURN LEFT AT DRE, PICK UP AND DROP OFF NORTON FARM, NYANDEZULU OR RIDER STREET TO PORT SHEPSTONE TAXI RANK DROP OFF	
12.3	KZPRERC2847363 - 3.3 NYANDEZULU (GUGULETHU) TO PORT SHEPSTONE (AMENDED) ALTERNATIVE 3: NYANDEZULU (GUGULETHU) D916 PICKS UP THE PASSENGERS TURN LEFT OKHALWENI SPORT GROUND, COMMUNITY HALL ESIKHALENI, MZINDLE KWAMAFU, NO.1 THINGWANA BRIDGE, MADWALENI, MZINDLE, KWAMAFU, NO.1 THINGWANA BRIDGE MADWALENI, PICK UP THE PASSENGERS AND DROP OFF KWAMAFU, NO.2 RAILWAY TRACKING TURN RIGHT P55 USING SAME ROUTE STATE ON PARAGRAPH 02 DROP OFF THE PASSENGERS AND PICK UP RETURN BACK IN THE SAME ROUTE WITH THE PASSENGERS.				
12.4	KZPRERC2847402 - 3.4 NYANDEZULU (GUGULETHU) TO PORT SHEPSTONE (AMENDED) ALTERNATIVE 4: NYANDEZULU (GUGULETHU) D916 OKHALWENI, PICK THE PASSENGERS MADLALA, NSANGWINI, TURN TO P55 PICK UP AND DROP OFF THE PASSENGERS GO ON WITH NYANDEZULU, BOMELA, KWATATA, ASSEMBLE OF GOD, SANGWENI, PICK UP AND DROP OFF THE PASSENGERS CROSS IZOTSHA ROBOTS PROCEED WITH P55, FOSI DROP OFF AND PICK UP PASSENGERS SOUTH COAST MALL, TURN LEFT MARINE DRIVE, MYOLA DRIVE IN, MCDONALD FARM, PICK AND DROP OFF PASSENGER NASH GARAGE, BOBOYI RIVER, DROP OFF AND PICK UP ALSO BEACH 02, DAWN VIEW SHIP WRECK, DROP OFF AND PICK UP PASSENGERS HOSPITAL CORNER STREET, MCATHUR STREET REYNOLD STREET, DENNIS SHEPSTONE STREET, QUARRY ROAD CROSS ROBOT AT NELSON MANDELA DRIVE INTO RIDER STREET INTO PORTSHEPSTONE TAXI RANK DROP OFF AND PICK UP THE PASSENGERS RETURN BACK WITH THE SAME ROUTE.				
12.5	3.5 NYANDEZUL LEFT JOIN P200 HANNES ELSA I CHURCH, PICK BATES PORTNA	RÒAD ZEST ŚTORE APOSTODEN, MEMEZI TUR NAMANDT FARM PICK UP AND DROP OFF PASS UP AND DROP OFF KZT, AT THE ROBOT TURN F	ANIA SPORT GROUN N LEFT PICK UP THE ENGERS GUMEDE F/ RIGHT AND JOIN N2 M	D, BUYANI, MAGWEGWE IZOTSHA STATION, AT THE ROBOTS TURN PASSENGERS AND DROP OFF PASS SKOGHIEM, KEEP ON RAM, AND TURN BACK TO P200 PROCEED PAS NOWEIGEN IARBURG PICK UP AND DROP OFF TURN LEFT MANDELA DRIVE EPSTONE TAXI RANK DROP OFF AND PICK UP THE PASSENGERS	
12.6	AND RETURN BACK WITH THE SAME ROUTE. KZPRERC2847500 - ALTERNATIVE 6 NYANDEZULU (MBUMBAZI) PICK UP THE PASSENGERS RETURN BACK TO P55, PASS NYANDEZULU SANGWENI, BETANIA SPORT GROUND BUYANI MAGWEGWE PICK UP AND DROP OFF PASSENGERS IZOTSHA STATION AT THE ROBOT TURN LEFT JOIN D440, PASS VAN ROOYEN, HOUSE TIMBER, PICK UP AND DROP OFF TOM RIVER SMEAD, FARM KEEP ON CROSS FREE WAY ABOVE HILLBILLION HOTEL DROP OFF AND PICK UP ESAYIDI FET COLLEGE DROP OFF AND PICK UP AT THE ROBOT TURN LEFT JOIN MARINE DRIVE R620 DROP OFF AND PICK UP PASSENASH GARAGE, DROP OFF AND PICK UP PASSENGERS BOBOYI RIVER OSLO BEACH NO.1, OSLO BEACH NO.2 DAWN VIEW SHIP WRECKM PORT SHEPSTONE HOSPITAL CORNER STREET QUARRY ROAD CROSS ROBOTS AT NELSON MANDELA DRIVE RIDER STREET INTO PORT SHEPSTONE TAXI ASSOCIATION TAXI RANK DROP OFF PASSENGERS AND PICK UP RETURN BACK WITH THE SAME ROUTE.				
12.7	NYANDEZULU T PASSENGERS.		GHT DAFELENI STOP	RE ROAD A442, MAPHUMULO, NKOMO PICK UP AND DROP OFF THE THAFENI KWAHLONGWANA, BHEQU, BRIDGE PICK UP AND DROP	
				OFF THE PASSENGERS AND PICK UP RETURN BACK WITH SAME	
12.8	KZPRERC2847598 - NYANDEZULU TO MARGATE (AMENDED) ALTERNATIVE 1: NYANDEZULU (OHLANGENI) BOUNDARIES PICK UP AND DROP OFF THE PASSENGERS EZIMANGWENI, MAVUNDLA SCHOOL PICK UP AND DROP OFF THE PASSENGERS TURN SHELEMBE KLUSNERS FARM, STANDPIPE, MSIKABA A2410, DROP OFF AND PICK UP PASSINGERS SANGWENI TAXI RANK, BETHANI SPORT GROUND, BUYANI CROSS ROBOTS P55, FOSI SHELLY BEACH BUS STOP DROP OFF AND PICK UP THE PASSENGERS RETURN RIGHT AND JOIN MARINE DRIVE R620 DROP OFF AND PICK UP PASSENGERS, UNION MOTORS, DROP OFF AND PICK UP ST. MIKES DROP OFF AND PICK UP PASSENGERS FEDERATED TIMBERS, MANABA DROP OFF AND PICK UP PASSENGERS LUCKY LOMATI, MIDAS INTO MARINE DRIVE DROP OFF AND PICK UP PASSENGERS MARINE DRIVE AND ARASMUS ROAD INTO R620, TO MARGATE TAXI DROP OFF AND PICK UP PASSENGERS RETURN BACK WITH SAME ROUTE.				
12.9	ALTERNATIVE 2 NYANDEZULU (3	SANGWENI) TAXI RANK TURN LEFT TO ROAD D1	014, MZOTHO PICK U	JP, ZULU GUMBI, MTOLO PICK UP, NKOSI NDWALANE, IZOTSHA P OFF PASSENGERS, RETURN BACK WITH SAME ROUTE WITH	

		transport Department: Transport Province of KwaZulu-N		GAZETTE LGKZNG28-2021-NOV REGION: ALL
12.10	ALTERNATIVE 3 NYANDEZULU (I SANGWENI, BET CROSS ROBOTS RIGHT AND JOIN PASSENGERS S PICK UP PASSE GO STRAIGHT T	NBUMBAZI) PICK UP AND DROP C HANI SPORT GROUND PICK UP A S, SOUTH COAST MALL DROP OFI I MARINE DRIVE R620 DROP OFF I MIKES R620, UVONGO BUS ST MGERS AT THE ROBOTS TURN RI	OFF PASSENGERS TURN RIGHT JOIN P55 PASS AND DROP OFF PASSENGERS, BUYANI, MAGW F AND PICK UP PASSENGERS, SHELLY BEACH AND PICK UP PASSENGERS AT PICK AND PAY OP DROP OFF AND PICK UP PASSENGERS, DC IGHT JOIN R33 MASINENGE DROP OFF AND PIC K UP PASSENGERS AT MARGATE TAXI RANK F	NYANDEZULU PICK UP AND DROP OFF PASSENGERS EGWE, IZOTSHA STATION PICK UP AND DROP OFF P55 DROP OFF PICK UP PASSENGERS, BUS STOP TURN (, UNION MOTORS DROP OFF AND PICK UP UGLAS MITCHEL, SPORT BIRD PARK DROP OFF AND DX UP PASSENGER, RETURN BACK TO R33 JOIN R620 20 JURN BACK USING THE SAME ROUTE DROP OFF AND
12.11	ALTERNATIVE 4 NYANDEZULU (E DROP OFF PASS PASS DROP OFI DROP OFF AND BUS STOP, DOU PICK UP PASSE TURN RIGHT IN	SIGQOKWENI) PICK UP AND DRC SENGERS BOMELA CHURCH, FAI'S PASSENGERS IZOTSHA ROBOT PICK UP PASSENGERS SHELLY IGLAS MITCHEL, BIRD PARK, FED NGERS MIDAS, TURN LEFT AT RC TO UPLAND ROAD DROP OFF PAS	OP OFF PASSENGERS CRECHE MACHI TURN R TH MISSION, KWATATA, PASS SANGWENI RANI 'S, KWAFOSI DROP OFF AND PICK UP PASSENI BEACH BUS STOP, UNION MOTORS, ST. MITCH IERATED TIMBERS, DROP OFF AND PICK UP PA BOT INTO MARINE DRIVE, DROP OFF AND PIC	IGHT INTO P55 NYANDEZULU KWANTAKA, PICK UP AND K, PASS BETANIA SPORT GROUND, KLUSNER FARM 3ERS SOUTH COAST MALL JOIN MARINE DRIVE R620, EL, DROP OFF AND PICK UP PASSENGERS UVONGO ISSENGERS MANABA, LUCKY LOMATI, DROP OFF AND K UP PASSENGER MARGATE HOTEL, MARGATE SANDS, ERASMAS ROAD DROP OFF AT SAPS AND TURN LEFT THE SAME ROUTE.

	transport Department: Transport		GAZETTE LGKZNG28-2021-NOV			
	Province of KwaZulu-Natal		REGION: ALL			
1)	Application Number: APP0124979	2)	Gazette Number: LGKZNG28-2021-NOV			
3)	Applicant: EM ZONDO ID NO. 6711085360085 Association: NYANDEZULU TAXI ASSOCIATION	4)	Applicant Address: P.O BOX 42856 PORT SHEPSTONE 4240			
5)	Existing Licence Holder: NOT APPLICABLE ID NO. NOT APPLICABLE	6)	Existing Licence Holder Address: NOT APPLICABLE			
7)	Type of application: ADD AUTHORISATIONS/ROUTES	8)	Operating Licence Number: LGKZN1003000653			
9)	Vehicle Type: MINIBUS	10)	1 X 15 (SEATED) + 0 (STANDING)			
11)	Region: UGU-OGWINI					
12.1	LEFT IZOTSHA ROBOTS, TURN RIGHT JOIN N2 MARBURG AND RIGHT INTO PORT SHEPSTONE RANK DROP OFF AND PICK U	YENI, PICK UP AND DRC TORE, MDLUNGWANA, S D TURN LEFT MANDEL/ IP RETURN BACK SAME	P OFF THE PASSENGERS MADLALA, TURN RIGHT INTO P55 SANGWENI RANK, BETANIA, SPORT GROUND, KISMER FARM, TURN I DRIVE BATES, PORT NATAL, TAJ HOTEL, TURN LEFT ROBOT AND ROUTE WITH THE PASSENGERS.			
12.2	KZPRERC2847304 - 3.2 NYANDEZULU (MBUMBAZI) TO PORT S ALTERNATIVE 2: NYANDEZULU (MBUMBAZI) TURN RIGHT JOIN P55 ROAD PICK PLANGWENI, MATHANGE, MANSFIELD FARM, LAYNETTE ROA PROCEED WITH PICK UP AND DROP OFF ON PARAGRAPH 01 THE PASSENGERS AND PICK UP THE PASSENGERS RETURN	UP AND DROP OFF KE D, D178 MNCHUNU STO TURN LEFT AT ROBOT	EP ON P55 ROAD PASS RAILWAY TRACKING, TURN LEFT AT			
12.3	KZPRERC2847353 - 3.3 NYANDEZULU (GUGULETHU) TO PORT SHEPSTONE (AMENDED) ALTERNATIVE 3: NYANDEZULU (GUGULETHU) D916 PICKS UP THE PASSENGERS TURN LEFT OKHALWENI SPORT GROUND, COMMUNITY HALL ESIKHALENI, MZINDLE KWAMAFU, NO.1 THINGWANA BRIDGE, MADWALENI, MZINDLE, KWAMAFU, NO.1 THINGWANA BRIDGE MADWALENI, PICK UP THE PASSENGERS AND DROP OFF KWAMAFU, NO.2 RAILWAY TRACKING TURN RIGHT P55 USING SAME ROUTE STATE ON PARAGRAPH 02 DROP OFF THE PASSENGERS AND PICK UP RETURN BACK IN THE SAME ROUTE WITH THE PASSENGERS.					
12.4	KZPRERC2847402 - 3.4 NYANDEZULU (GUGULETHU) TO PORT SHEPSTONE (AMENDED) ALTERNATIVE 4: NYANDEZULU (GUGULETHU) D916 OKHALWENI, PICK THE PASSENGERS MADLALA, NSANGWINI, TURN TO P55 PICK UP AND DROP OFF THE PASSENGERS GO ON WITH NYANDEZULU, BOMELA, KWATATA, ASSEMBLE OF GOD, SANGWENI, PICK UP AND DROP OFF THE PASSENGERS CROSS IZOTSHA ROBOTS PROCEED WITH P55, FOSI DROP OFF AND PICK UP PASSENGERS SOUTH COAST MALL, TURN LEFT MARINE DRIVE, MYOLA DRIVE IN, MCDONALD FARM, PICK AND DROP OFF PASSENGERS NASH GARAGE, BOBOYI RIVER, DROP OFF AND PICK UP ALSO BEACH 02, DAWN VIEW SHIP WRECK, DROP OFF AND PICK UP PASSENGERS HOSPITAL CORNER STREET, MCATHUR STREET REYNOLD STREET, DENNIS SHEPSTONE STREET, QUARRY ROAD CROSS ROBOT AT NELSON MANDELA DRIVE INTO RIDER STREET INTO PORTSHEPSTONE TAXI RANK DROP OFF AND PICK UP THE PASSENGERS RETURN BACK WITH THE SAME ROUTE.					
12.5	3.5 NYANDEZULU (MBUMBAZI) PICK UP THE PASSENGERS BE LEFT JOIN P200 ROAD ZEST STORE APOSTODEN, MEMEZI TL HANNES ELSA NIAMANDT FARM PICK UP AND DROP OFF PAS CHURCH, PICK UP AND DROP OFF KZT, AT THE ROBOT TURN	KZPRERC2847451 - ALTERNATIVE 5 (AMENDMENT OF ROUTES) 3.5 NYANDEZULU (MBUMBAZI) PICK UP THE PASSENGERS BETANIA SPORT GROUND, BUYANI, MAGWEGWE IZOTSHA STATION, AT THE ROBOTS TURN LEFT JOIN P200 ROAD ZEST STORE APOSTODEN, MEMEZI TURN LEFT PICK UP THE PASSENGERS AND DROP OFF PASS SKOGHIEM, KEEP ON HANNES ELSA NIAMANDT FARM PICK UP AND DROP OFF PASSENGERS GUMEDE FARM, AND TURN BACK TO P200 PROCEED PAS NOWEIGEN CHURCH, PICK UP AND DROP OFF KZT, AT THE ROBOT TURN RIGHT AND FURN BACK DOP OFF FURN LEFT MANDELA DRIVE BATES PORTNATAL. TAJ HOTEL PROCEED AT THE ROBOT TURN LEFT TO PORT SHEPSTONE TAXI RANK DROP OFF AND PICK UP THE PASSENGERS				
12.6	KZPRERC2847500 - ALTERNATIVE 6 KZPRERC2847500 - ALTERNATIVE 6 NYANDEZULU (MBUMBAZI) PICK UP THE PASSENGERS RETURN BACK TO P55, PASS NYANDEZULU SANGWENI, BETANIA SPORT GROUND BUYANI MAGWEGWE PICK UP AND DROP OFF PASSENGERS IZOTSHA STATION AT THE ROBOT TURN LEFT JOIN D440, PASS VAN ROOYEN, HOUSE TIMBER, PICK UP AND DROP OFF TOM RIVER SMEAD, FARM KEEP ON CROSS FREE WAY ABOVE HILLBILION HOTEL DROP OFF AND PICK UP ESAYIDI FET COLLEGE DROP OFF AND PICK UP AT THE ROBOT TURN LEFT JOIN MARINE DRIVE R620 DROP OFF AND PICK UP PASS NASH GARAGE, DROP OFF AND PICK UP PASSENGERS BOBOYI RIVER OSLO BEACH NO.1, OSLO BEACH NO.2 DAWN VIEW SHIP WRECKM PORT SHEPSTONE HOSPITAL CORNER STREET QUARRY ROAD CROSS ROBOTS AT NELSON MANDELA DRIVE RIDER STREET INTO PORT SHEPSTONE TAXI ASSOCIATION TAXI RANK DROP OFF PASSENGERS AND PICK UP RETURN BACK WITH THE SAME ROUTE.					
12.7						
			OFF THE PASSENGERS AND PICK UP RETURN BACK WITH SAME			
12.8	ROUTE. KZPRERC2847598 - NYANDEZULU TO MARGATE (AMENDED) ALTERNATIVE 1: NYANDEZULU (OHLANGENI) BOUNDARIES PICK UP AND DROP OFF THE PASSENGERS EZIMANGWENI, MAVUNDLA SCHOOL PICK UP AND DROP OFF THE PASSENGERS TURN SHELEMBE KLUSNERS FARM, STANDPIPE, MSIKABA A2410, DROP OFF AND PICK UP PASSINGERS SANGWENI TAXI RANK, BETHANI SPORT GROUND, BUYANI CROSS ROBOTS P55, FOSI SHELLY BEACH BUS STOP DROP OFF AND PICK UP THE PASSENGERS RETURN RIGHT AND JOIN MARINE DRIVE R620 DROP OFF AND PICK UP PASSENGERS, UNION MOTORS, DROP OFF AND PICK UP THE PASSENGERS RETURN RIGHT AND JOIN MARINE DRIVE R620 DROP OFF AND PICK UP PASSENGERS, UNION MOTORS, DROP OFF AND PICK UP 9T. MIKES DROP OFF AND PICK UP PASSENGERS FEDERATED TIMBERS, MANABA DROP OFF AND PICK UP PASSENGERS LUCKY LOMATI, MIDAS INTO MARINE DRIVE DROP OFF AND PICK UP PASSENGERS MARINE DRIVE AND ARASMUS ROAD INTO R620,TO MARGATE TAXI DROP OFF AND PICK UP PASSENGERS RETURN BACK WITH SAME ROUTE.					
12.9		D1014, MZOTHO PICK U	IP, ZULU GUMBI, MTOLO PICK UP, NKOSI NDWALANE, IZOTSHA P OFF PASSENGERS, RETURN BACK WITH SAME ROUTE WITH			

		transport Department: Transport Province of KwaZulu-N	Action Action Action Content of C
12.10	ALTERNATIVE 3: NYANDEZULU (M SANGWENI, BET CROSS ROBOTS RIGHT AND JOIN PASSENGERS S PICK UP PASSEI GO STRAIGHT T	BUMBAZI) PICK UP AND DROP O HANI SPORT GROUND PICK UP A S, SOUTH COAST MALL DROP OFF I MARINE DRIVE R620 DROP OFF T. MIKES R620, UVONGO BUS ST MGERS AT THE ROBOTS TURN RI	FF PASSENGERS TURN RIGHT JOIN P55 PASS NYANDEZULU PICK UP AND DROP OFF PASSENGERS ND DROP OFF PASSENGERS, BUYANI, MAGWEGWE, IZOTSHA STATION PICK UP AND DROP OFF P55 AND PICK UP PASSENGERS, SHELLY BEACH DROP OFF PICK UP PASSENGERS, BUS STOP TURN AND PICK UP PASSENGERS AT PICK AND PAY. UNION MOTORS DROP OFF AND PICK UP OP DROP OFF AND PICK UP PASSENGERS, DOUGLAS MITCHEL, SPORT BIRD PARK DROP OFF AND GHT JOIN R33 MASINENGE DROP OFF AND PICK UP PASSENGER, RETURN BACK TO R33 JOIN R620 (UP PASSENGERS AT MARGATE TAXI RANK RETURN BACK USING THE SAME ROUTE DROP OFF AND
12.11	ALTERNATIVE 4: NYANDEZULU (E DROP OFF PASS PASS DROP OFF DROP OFF AND BUS STOP, DOU PICK UP PASSEI TURN RIGHT INT	SIGQOKWENI) PICK UP AND DRC SENGERS BOMELA CHURCH, FAIT PASSENGERS IZOTSHA ROBOT PICK UP PASSENGERS SHELLY GLAS MITCHEL, BIRD PARK, FEDI NGERS MIDAS, TURN LEFT AT RC TO UPLAND ROAD DROP OFF PAS	I) TO MARGATE (AMENDED) DP OFF PASSENGERS CRECHE MACHI TURN RIGHT INTO P55 NYANDEZULU KWANTAKA, PICK UP AND TH MISSION, KWATATA, PASS SANGWENI RANK, PASS BETANIA SPORT GROUND, KLUSNER FARM S, KWAFOSI DROP OFF AND PICK UP PASSENGERS SOUTH COAST MALL JOIN MARINE DRIVE R620, IEACH BUS STOP, UNION MOTORS, ST. MITCHEL, DROP OFF AND PICK UP PASSENGERS UVONGO ERATED TIMBERS, DROP OFF AND PICK UP PASSENGERS MANABA, LUCKY LOMATI, DROP OFF AND IBOT INTO MARINE DRIVE,DROP OFF AND PICK UP PASSENGER MARGATE HOTEL, MARGATE SANDS, ISENGERS PAVELLION AND TURN RIGHT INTO ERASMAS ROAD DROP OFF AT SAPS AND TURN LEFT D PICK UP PASSENGERS RETURN BACK WITH THE SAME ROUTE.

	transport Department: Transport	—	GAZETTE LGKZNG28-2021-NOV REGION: ALL			
	Province of KwaZulu-N	latal				
1) 3)	Application Number: APP0124980 Applicant: EM ZONDO	2) 4)	Gazette Number: LGKZNG28-2021-NOV Applicant Address:			
	ID NO. 6711085360085 Association: NYANDEZULU TAXI ASSOCIATIO		P.O BOX 42856 PORT SHEPSTONE 4240			
5)	Existing Licence Holder: NOT APPLICABLE ID NO. NOT APPLICABLE	6)	Existing Licence Holder Address: NOT APPLICABLE			
7)	Type of application: ADD AUTHORISATIONS/	ROUTES 8)	Operating Licence Number: LGKZN1003000873			
9)	Vehicle Type: MINIBUS	10)	1 X 15 (SEATED) + 0 (STANDING)			
11)	Region: UGU-OGWINI					
12.1	NORTON FARM, KWANTAKA, BOMELA CHURCH, I LEFT IZOTSHA ROBOTS, TURN RIGHT JOIN N2 M. RIGHT INTO PORT SHEPSTONE RANK DROP OFF	TO OKHAKWENI, PICK UP AND DR KWATATA STORE, MDLUNGWANA, ARBURG AND TURN LEFT MANDEL AND PICK UP RETURN BACK SAM	OP OFF THE PASSENGERS MADLALA, TURN RIGHT INTO P55 SANGWENI RANK, BETANIA, SPORT GROUND, KISMER FARM, TURN A DRIVE BATES, PORT NATAL, TAJ HOTEL, TURN LEFT ROBOT AND IE ROUTE WITH THE PASSENGERS.			
12.2	PLANGWENI, MATHANGE, MANSFIELD FARM, LAY	5 ROAD PICK UP AND DROP OFF K (NETTE ROAD, D178 MNCHUNU ST RAGRAPH 01 TURN LEFT AT ROBO	D) IEEP ON P55 ROAD PASS RAILWAY TRACKING, TURN LEFT AT FORE, PICK UP AND DROP OFF NORTON FARM, NYANDEZULU T OR RIDER STREET TO PORT SHEPSTONE TAXI RANK DROP OFF			
12.3	KZPRERC2847353 - 3.3 NYANDEZULU (GUGULETHU) TO PORT SHEPSTONE (AMENDED) ALTERNATIVE 3: NYANDEZULU (GUGULETHU) D916 PICKS UP THE PASSENGERS TURN LEFT OKHALWENI SPORT GROUND, COMMUNITY HALL ESIKHALENI, MZINDLE KWAMAFU, NO.1 THINGWANA BRIDGE, MADWALENI, MZINDLE, KWAMAFU, NO.1 THINGWANA BRIDGE MADWALENI, PICK UP THE PASSENGERS AND DROP OFF KWAMAFU, NO.2 RAILWAY TRACKING TURN RIGHT P55 USING SAME ROUTE STATE ON PARAGRAPH 02 DROP OFF THE PASSENGERS AND PICK UP RETURN BACK IN THE SAME ROUTE WITH THE PASSENGERS.					
12.4	KZPRERC2847402 - 3.4 NYANDEZULU (GUGULETHU) TO PORT SHEPSTONE (AMENDED) ALTERNATIVE 4: NYANDEZULU (GUGULETHU) D916 OKHALWENI, PICK THE PASSENGERS MADLALA, NSANGWINI, TURN TO P55 PICK UP AND DROP OFF THE PASSENGERS GO ON WITH NYANDEZULU, BOMELA, KWATATA, ASSEMBLE OF GOD, SANGWENI, PICK UP AND DROP OFF THE PASSENGERS CROSS IZOTSHA ROBOTS PROCEDED WITH P55, FOSI DROP OFF AND PICK UP PASSENGERS SOUTH COAST MALL, TURN LEFT MARINE DRIVE, MYOLA DRIVE IN, MCDONALD FARM, PICK AND DROP OFF PASSENGER NASH GARAGE, BOBOYI RIVER, DROP OFF AND PICK UP ALSO BEACH 02, DAWN VIEW SHIP WRECK, DROP OFF AND PICK UP PASSENGER NASH GARAGE, BOBOYI RIVER, DROP OFF AND PICK UP ALSO BEACH 02, DAWN VIEW SHIP WRECK, DROP OFF AND PICK UP PASSENGERS INOSPITAL CORNER STREET, MCATHUR STREET REYNOLD STREET, DENNIS SHEPSTONE STREET, QUARRY ROAD CROSS ROBOT AT NELSON MANDELA DRIVE INTO RIDER STREET INTO PORTSHEPSTONE TAXI RANK DROP OFF AND PICK UP THE PASSENGERS RETURN BACK WITH THE SAME ROUTE.					
12.5	3.5 NYANDEZULU (MBUMBAZI) PICK UP THE PAS LEFT JOIN P200 ROAD ZEST STORE APOSTODEN HANNES ELSA NIAMANDT FARM PICK UP AND DF CHURCH, PICK UP AND DROP OFF KZT, AT THE F	KZPRERC2847451 - ALTERNATIVE 5 (AMENDMENT OF ROUTES) 3.5 NYANDEZULU (MBUMBAZI) PICK UP THE PASSENGERS BETANIA SPORT GROUND, BUYANI, MAGWEGWE IZOTSHA STATION, AT THE ROBOTS TURN LEFT JOIN P200 ROAD ZEST STORE APOSTODEN, MEMEZI TURN LEFT PICK UP THE PASSENGERS AND DROP OFF PASS SKOGHIEM, KEEP ON HANNES ELSA NIAMANDT FARM PICK UP AND DROP OFF PASSENGERS GUIDE FARM, AND TURN BACK TO P200 PROCEED PAS NOWEIGEN CHURCH, PICK UP AND DROP OFF KZT, AT THE ROBOT TURN RIGHT AND JOIN N2 MARBURG PICK UP AND DROP OFF FURD LEFT MANDELA DRIVE BATES PORTNATAL, TAJ HOTEL PROCEED AT THE ROBOT TURN LEFT TO PORT SHEPSTONE TAXI RANK DROP OFF AND PICK UP THE PASSENGERS				
12.6	KZPRERC2847500 - ALTERNATIVE 6 NYANDEZULU (MBUMBAZI) PICK UP THE PASSENGERS RETURN BACK TO P55, PASS NYANDEZULU SANGWENI, BETANIA SPORT GROUND BUYANI MAGWEGWE PICK UP AND DROP OFF PASSENGERS IZOTSHA STATION AT THE ROBOT TURN LEFT JOIN D440, PASS VAN ROOYEN, HOUSE TIMBER, PICK UP AND DROP OFF TOM RIVER SMEAD, FARM KEEP ON CROSS FREE WAY ABOVE HILLBILION HOTEL DROP OFF AND PICK UP ESAYIDI FET COLLEGE DROP OFF AND PICK UP AT THE ROBOT TURN LEFT JOIN MARINE DRIVE R620 DROP OFF AND PICK UP PASS NASH GARAGE, DROP OFF AND PICK UP PASSENGERS BOBOYI RIVER OSLO BEACH NO.1, OSLO BEACH NO.2 DAWN VIEW SHIP WRECKM PORT SHEPSTONE HOSPITAL CORNER STREET QUARRY ROAD CROSS ROBOTS AT NELSON MANDELA DRIVE RIDER STREET INTO PORT SHEPSTONE TAXI ASSOCIATION TAXI RANK DROP OFF PASSENGERS AND PICK UP RETURN BACK WITH THE SAME ROUTE.					
12.7	PASSENGERS.	BERS, TURN RIGHT DAFELENI STO	RE ROAD A442, MAPHUMULO, NKOMO PICK UP AND DROP OFF THE			
			, THAFENI KWAHLONGWANA, BHEQU, BRIDGE PICK UP AND DROP P OFF THE PASSENGERS AND PICK UP RETURN BACK WITH SAME			
12.8	ROUTE. KZPRERC2847598 - NYANDEZULU TO MARGATE (AMENDED) ALTERNATIVE 1: NYANDEZULU (OHLANGENI) BOUNDARIES PICK UP AND DROP OFF THE PASSENGERS EZIMANGWENI, MAVUNDLA SCHOOL PICK UP AND DROP OFF THE PASSENGERS TURN SHELEMBE KLUSNERS FARM, STANDPIPE, MSIKABA A2410, DROP OFF AND PICK UP PASSINGERS SANGWENI TAXI RANK, BETHANI SPORT GROUND, BUYANI CROSS ROBOTS P55, FOSI SHELLY BEACH BUS STOP DROP OFF AND PICK UP THE PASSENGERS RETURN RIGHT AND JOIN MARINE DRIVE R620 DROP OFF AND PICK UP PASSENGERS, UNION MOTORS, DROP OFF AND PICK UP THE PASSENGERS RETURN DRICK UP PASSENGERS FEDERATED TIMBERS, MANABA DROP OFF AND PICK UP PASSENGERS LUCKY LOMATI, MIDAS INTO MARINE DRIVE DROP OFF AND PICK UP PASSENGERS MARINE DRIVE AND ARASMUS ROAD INTO R620, TO MARGATE TAXI DROP OFF AND PICK UP PASSENGERS RETURN BACK WITH SAME ROUTE.					
12.9		T TO ROAD D1014, MZOTHO PICK	UP, ZULU GUMBI, MTOLO PICK UP, NKOSI NDWALANE, IZOTSHA OP OFF PASSENGERS, RETURN BACK WITH SAME ROUTE WITH			

		transport Department: Transport Province of KwaZulu-Na	atal GAZETTE LGKZNG28-2021-NOV REGION: ALL	
12.10	2.10 KZPRERC2847696 - NYANDEZULU (MBUMBAZI) TO MARGATE (AMENDED) ALTERNATIVE 3: NYANDEZULU (MBUMBAZI) PICK UP AND DROP OFF PASSENGERS TURN RIGHT JOIN P55 PASS NYANDEZULU PICK UP AND DROP OFF PASSENGERS; SANGWEN, BETHANI SPORT GROUND PICK UP AND DROP OFF PASSENGERS, BUYANI, MAGWEGWE, IZOTSHA STATION PICK UP AND DROP OFF PASSENGERS; SANGWEN, BETHANI SPORT GROUND PICK UP AND DROP OFF PASSENGERS, SHELLY BEACH DROP OFF PICK UP PASSENGERS, BUS STOP TURN RIGHT AND JOIN MARINE DRIVE R620 DROP OFF AND PICK UP PASSENGERS AT PICK AND PAY, UNION MOTORS DROP OFF AND PICK UP PASSENGERS ST. MIKES R620, UVONG BUS STOP DROP OFF AND PICK UP PASSENGERS, DUGLAS MITCHEL, SPORT BIRD PARK DROP OFF AND PICK UP PASSENGERS AT THE ROBOTS TURN RIGHT JOIN R33 MASINENGE DROP OFF AND PICK UP PASSENGERS, RETURN BACK TO R33 JOIN R620 GO STRAIGHT TO MARGATE DROP OFF AND PICK UP PASSENCERS AT MARGATE TAXI RANK RETURN BACK USING THE SAME ROUTE DROP OFF AND PICK UP PASSENGERS AND RETURN BACK WITH THE SAME ROUTE.			
12.11	ALTERNATIVE 4 NYANDEZULU (E DROP OFF PAS: PASS DROP OFI DROP OFF AND BUS STOP, DOU PICK UP PASSE TURN RIGHT IN	SIGQOKWENI) PICK UP AND DROF SENGERS BOMELA CHURCH, FAITI F PASSENGERS IZOTSHA ROBOTS PICK UP PASSENGERS SHELLY BE IGLAS MITCHEL, BIRD PARK, FEDE NGERS MIDAS, TURN LEFT AT ROE TO UPLAND ROAD DROP OFF PASS) TO MARGATE (AMENDED) P OFF PASSENGERS CRECHE MACHI TURN RIGHT INTO P55 NYANDEZULU KWANTAKA, PICK UP AND H MISSION, KWATATA, PASS SANGWENI RANK, PASS BETANIA SPORT GROUND, KLUSNER FARM), KWAFOSI DROP OFF AND PICK UP PASSENGERS SOUTH COAST MALL JOIN MARINE DRIVE R620, EACH BUS STOP, UNION MOTORS, ST. MITCHEL, DROP OFF AND PICK UP PASSENGERS UVONGO (RATED TIMBERS, DROP OFF AND PICK UP PASSENGERS MANABA, LUCKY LOMATI, DROP OFF AND 30T INTO MARINE DRIVE,DROP OFF AND PICK UP PASSENGER MARGATE HOTEL, MARGATE SANDS, SENGERS PAVELLION AND TURR NIGHT INTO ERASMAS ROAD DROP OFF AT SAPS AND TURN LEFT D PICK UP PASSENGERS RETURN BACK WITH THE SAME ROUTE.	

2		Pepartment: ransport		GAZETTE LGKZNG28-2021-NOV
	P	rovince of KwaZulu-Natal		REGION: ALL
1)	Application Number	er: APP0124981	2)	Gazette Number: LGKZNG28-2021-NOV
3)	Applicant: EM ZON ID NO. 6711085360 Association: NYAN		4)	Applicant Address: P.O BOX 42856 PORT SHEPSTONE 4240
5)	Existing Licence H ID NO. NOT APPLIC	older: NOT APPLICABLE CABLE	6)	Existing Licence Holder Address: NOT APPLICABLE
7)	Type of application	: ADD AUTHORISATIONS/ROUTES	8)	Operating Licence Number: LGKZN1003000871
9)	Vehicle Type: MINI	BUS	10)	1 X 15 (SEATED) + 0 (STANDING)
11)	Region: UGU-OGW	/INI		
12.1	NYANDEZULU (GUC NORTON FARM, KW LEFT IZOTSHA ROE RIGHT INTO PORT S	VANTAKA, BOMELA CHURCH, KWATATA STORE, MDLUNG 30TS, TURN RIGHT JOIN N2 MARBURG AND TURN LEFT N SHEPSTONE RANK DROP OFF AND PICK UP RETURN BA	AND DRO GWANA, MANDEL CK SAMI	OP OFF THE PASSENGERS MADLALA, TURN RIGHT INTO P55 SANGWENI RANK, BETANIA, SPORT GROUND, KISMER FARM, TURN A DRIVE BATES, PORT NATAL, TAJ HOTEL, TURN LEFT ROBOT AND E ROUTE WITH THE PASSENGERS.
12.2	ALTERNATIVE 2: NYANDEZULU (MBU PLANGWENI, MATH PROCEED WITH PIO	IANGE, MANSFIELD FARM, LAYNETTE ROAD, D178 MNCH	P OFF KE IUNU ST T ROBOI	D) EEP ON P55 ROAD PASS RAILWAY TRACKING, TURN LEFT AT ORE, PICK UP AND DROP OFF NORTON FARM, NYANDEZULU F OR RIDER STREET TO PORT SHEPSTONE TAXI RANK DROP OFF
12.3	KZPRERC2847353 - 3.3 NYANDEZULU (GUGULETHU) TO PORT SHEPSTONE (AMENDED) ALTERNATIVE 3: NYANDEZULU (GUGULETHU) D916 PICKS UP THE PASSENGERS TURN LEFT OKHALWENI SPORT GROUND, COMMUNITY HALL ESIKHALENI, MZINDLE KWAMAFU, NO.1 THINGWANA BRIDGE, MADWALENI, MZINDLE, KWAMAFU, NO.1 THINGWANA BRIDGE MADWALENI, PICK UP THE PASSENGERS AND DROP OFF KWAMAFU, NO.2 RAILWAY TRACKING TURN RIGHT P55 USING SAME ROUTE STATE ON PARAGRAPH 02 DROP OFF THE PASSENGERS AND PICK UP RETURN BACK IN THE SAME ROUTE WITH THE PASSENGERS.			
12.4	KZPRERC2847402 - 3.4 NYANDEZULU (GUGULETHU) TO PORT SHEPSTONE (AMENDED) ALTERNATIVE 4: NYANDEZULU (GUGULETHU) D916 OKHALWENI, PICK THE PASSENGERS MADLALA, NSANGWINI, TURN TO P55 PICK UP AND DROP OFF THE PASSENGERS GO ON WITH NYANDEZULU, BOMELA, KWATATA, ASSEMBLE OF GOD, SANGWENI, PICK UP AND DROP OFF THE PASSENGERS CROSS IZOTSHA ROBOTS PROCEED WITH P55, FOSI DROP OFF AND PICK UP PASSENGERS SOUTH COAST MALL, TURN LEFT MARINE DRIVE, MYOLA DRIVE IN, MCDONALD FARM, PICK AND DROP OFF PASSENGER NASH GARAGE, BOBOYI RIVER, DROP OFF AND PICK UP ALSO BEACH 02, DAWN VIEW SHIP WRECK, DROP OFF AND PICK UP PASSENGERS HOSTIAL CORNER STREET, MCATHUR STREET REYNOLD STREET, DENNIS SHEPSTONE STREET, QUARRY ROAD CROSS ROBOT AT NELSON MANDELA DRIVE INTO RIDER STREET INTO PORTSHEPSTONE TAXI RANK DROP OFF AND PICK UP THE			
12.5	3.5 NYANDEZULU (I LEFT JOIN P200 RO HANNES ELSA NIAM CHURCH, PICK UP J	PASSENGERS RETURN BACK WITH THE SAME ROUTE. KZPRERC2847451 - ALTERNATIVE 5 (AMENDMENT OF ROUTES) 3.5 NYANDEZULU (MBUMBAZI) PICK UP THE PASSENGERS BETANIA SPORT GROUND, BUYANI, MAGWEGWE IZOTSHA STATION, AT THE ROBOTS TURN LEFT JOIN P200 ROAD ZEST STORE APOSTODEN, MEMEZI TURN LEFT PICK UP THE PASSENGERS AND DROP OFF PASS SKOGHIEM, KEEP ON HANNES ELSA NIAMANDT FARM PICK UP AND DROP OFF PASSENGERS GUMEDE FARM, AND TURN BACK TO P200 PROCEED PAS NOWEIGEN CHURCH, PICK UP AND DROP OFF KZT, AT THE ROBOT TURN RIGHT AND JOIN NZ WARBURG PICK UP AND DROP OFF TURN LEFT MANDELA DRIVE BATES PORTNATAL, TAI HOTEL PROCEED AT THE ROBOT TURN LEFT TO PORT SHEPSTONE TAXI RANK DROP OFF AND PICK UP THE PASSENGERS		
12.6	KZPRERC2847500 - ALTERNATIVE INCOMENTATION ALTERNATIVE ROOTE. KZPRERC2847500 - ALTERNATIVE 6 NYANDEZULU (MBUMBAZI) PICK UP THE PASSENGERS RETURN BACK TO P55, PASS NYANDEZULU SANGWENI, BETANIA SPORT GROUND BUYANI MAGWEGWE PICK UP AND DROP OFF PASSENGERS IZOTSHA STATION AT THE ROBOT TURN LEFT JOIN D440, PASS VAN ROOYEN, HOUSE TIMBER, PICK UP AND DROP OFF TOM RIVER SMEAD, FARM KEEP ON CROSS FREE WAY ABOVE HILLBILLION HOTEL DROP OFF AND PICK UP ESAYIDI FET COLLEGE DROP OFF AND PICK UP AT THE ROBOT TURN LEFT JOIN MARINE DRIVE R620 DROP OFF AND PICK UP PASS NASH GARAGE, DROP OFF AND PICK UP PASSENGERS BOBOYI RIVER OSLO BEACH NO. 1, OSLO BEACH NO. 2 DAWN VIEW SHIP WRECKM PORT SHEPSTONE HOSPITAL CORNER STREET QUARRY ROAD CROSS ROBOTS AT NELSON MANDELA DRIVE RIDER STREET INTO PORT SHEPSTONE TAXI ASSOCIATION TAXI RANK DROP OFF PASSENGERS AND PICK UP RETURN BACK WITH THE SAME ROUTE.			
12.7	NYANDEZULU TAXI PASSENGERS.			RE ROAD A442, MAPHUMULO, NKOMO PICK UP AND DROP OFF THE
				THAFENI KWAHLONGWANA, BHEQU, BRIDGE PICK UP AND DROP P OFF THE PASSENGERS AND PICK UP RETURN BACK WITH SAME
12.8	ALTERNATIVE 1: NYANDEZULU (OHL THE PASSENGERS BETHANI SPORT GI AND JOIN MARINE I PASSENGERS FED	TURN SHELEMBE KLUSNERS FARM, STANDPIPE, MSIKA ROUND, BUYANI CROSS ROBOTS P55, FOSI SHELLY BEA DRIVE R620 DROP OFF AND PICK UP PASSENGERS, UNIO ERATED TIMBERS, MANABA DROP OFF AND PICK UP PAS ERS MARINE DRIVE AND ARASMUS ROAD INTO R620,TO	BA A241 CH BUS ON MOT SSENGE	RS EZIMANGWENI, MAVUNDLA SCHOOL PICK UP AND DROP OFF O, DROP OFF AND PICK UP PASSINGERS SANGWENI TAXI RANK, STOP DROP OFF AND PICK UP THE PASSENGERS RETURN RIGHT ORS, DROP OFF AND PICK UP ST. MIKES DROP OFF AND PICK UP RS LUCKY LOMATI, MIDAS INTO MARINE DRIVE DROP OFF AND TE TAXI DROP OFF AND PICK UP PASSENGERS RETURN BACK
12.9	ALTERNATIVE 2: NYANDEZULU (SAN			UP, ZULU GUMBI, MTOLO PICK UP, NKOSI NDWALANE, IZOTSHA P OFF PASSENGERS, RETURN BACK WITH SAME ROUTE WITH

		transport Department: Transport Province of KwaZulu-N	Action Action Action Content of C
12.10	ALTERNATIVE 3: NYANDEZULU (M SANGWENI, BET CROSS ROBOTS RIGHT AND JOIN PASSENGERS S PICK UP PASSEI GO STRAIGHT T	BUMBAZI) PICK UP AND DROP O HANI SPORT GROUND PICK UP A S, SOUTH COAST MALL DROP OFF I MARINE DRIVE R620 DROP OFF T. MIKES R620, UVONGO BUS ST MGERS AT THE ROBOTS TURN RI	FF PASSENGERS TURN RIGHT JOIN P55 PASS NYANDEZULU PICK UP AND DROP OFF PASSENGERS ND DROP OFF PASSENGERS, BUYANI, MAGWEGWE, IZOTSHA STATION PICK UP AND DROP OFF P55 AND PICK UP PASSENGERS, SHELLY BEACH DROP OFF PICK UP PASSENGERS, BUS STOP TURN AND PICK UP PASSENGERS AT PICK AND PAY. UNION MOTORS DROP OFF AND PICK UP OP DROP OFF AND PICK UP PASSENGERS, DOUGLAS MITCHEL, SPORT BIRD PARK DROP OFF AND GHT JOIN R33 MASINENGE DROP OFF AND PICK UP PASSENGER, RETURN BACK TO R33 JOIN R620 (UP PASSENGERS AT MARGATE TAXI RANK RETURN BACK USING THE SAME ROUTE DROP OFF AND
12.11	ALTERNATIVE 4: NYANDEZULU (E DROP OFF PASS PASS DROP OFF DROP OFF AND BUS STOP, DOU PICK UP PASSEI TURN RIGHT INT	SIGQOKWENI) PICK UP AND DRC SENGERS BOMELA CHURCH, FAIT PASSENGERS IZOTSHA ROBOT PICK UP PASSENGERS SHELLY GLAS MITCHEL, BIRD PARK, FEDI NGERS MIDAS, TURN LEFT AT RC TO UPLAND ROAD DROP OFF PAS	I) TO MARGATE (AMENDED) DP OFF PASSENGERS CRECHE MACHI TURN RIGHT INTO P55 NYANDEZULU KWANTAKA, PICK UP AND TH MISSION, KWATATA, PASS SANGWENI RANK, PASS BETANIA SPORT GROUND, KLUSNER FARM S, KWAFOSI DROP OFF AND PICK UP PASSENGERS SOUTH COAST MALL JOIN MARINE DRIVE R620, IEACH BUS STOP, UNION MOTORS, ST. MITCHEL, DROP OFF AND PICK UP PASSENGERS UVONGO ERATED TIMBERS, DROP OFF AND PICK UP PASSENGERS MANABA, LUCKY LOMATI, DROP OFF AND IBOT INTO MARINE DRIVE,DROP OFF AND PICK UP PASSENGER MARGATE HOTEL, MARGATE SANDS, ISENGERS PAVELLION AND TURN RIGHT INTO ERASMAS ROAD DROP OFF AT SAPS AND TURN LEFT D PICK UP PASSENGERS RETURN BACK WITH THE SAME ROUTE.

		transport Department: Transport Province of KwaZulu-Natal		GAZETTE LGKZNG28-2021-NOV REGION: ALL
1)	Application Nur	nber: APP0133603	2)	Gazette Number: LGKZNG28-2021-NOV
3)	Applicant: MP S ID NO. 59050754 Association: MI		4)	Applicant Address: Z357 KHONTO CLOSE UMLAZI TOWNSHIP KWA-ZULU NATAL 4066
5)	Existing Licenc ID NO. NOT APP	e Holder: NOT APPLICABLE PLICABLE	6)	Existing Licence Holder Address: NOT APPLICABLE
7)	Type of applicat	tion: NEW OPERATING LICENCE	8)	Operating Licence Number: NOTAVAILABLE
9)	Vehicle Type: M	IINIBUS	10)	1 X 14 (SEATED) + 0 (STANDING)
11)	Region: NINGIZ	MU 1		
12.1		0050220 - CONDITIONS / RESTRICTIONS 5 MAY BE PICKED UP AND / OR SET DOWN ONLY AT DESIGN	ATED TA	XI RANKS OR TAXI STOPS, WHICH SHALL EXCLUDE BUS STOPS.
	2.ON THE INBOU	JND TRIP TO ISIPINGO, NO PASSENGERS MAY BE PICKED L RANK.	IP END F	OUTE FROM REACHING MALUKAZI, UNTIL REACHING THE
	3.ON THE RETU	RN TRIP TO UMBUMBULU, NO PASSENGERS MAY BE SET D	OWN UN	TIL PASSING MALUKAZI , SUBJECT TO CONDITION 5 BELOW.
	4.ENTRY OR RA MUST BE SUPPI	NKING ON PRIVATE PROPERTY IS NOT PERMITTED WITHOU LIED TO THE BOARD.	JT THE V	VRITTEN PERMISSION OF THE LANDLORD, A COPY OF WHICH
), THE PICKING UP OR SETTING DOWN OF PASSENGERS OF		A COMMON ROUTE, AS CONTEMPLATED BY SECTION 88(2)(B) OF ROUTE IS NOT PERMITTED. A COPY OF SUCH AGREEMENT MUST
		HETHER ON-STREET OR OFF-STREET, ONLY THE TAXIS THA ESS VEHICLES MUST HOLD ELSEWHERE AT DESIGNATED F		BE ACCOMMODATED IN THE DEMARCATED AREA MAY OCCUPY IS AREAS
		S OR LETTERS OF AUTHORITY MUST BE PRODUCED IN RESOVINCIAL DESTINATIONS	SPECT C	F ALL RANKS IN MUNICIPAL AREAS, MAJOR TOWNS AND CITIES
	GOOD FAITH AN CONFLICT DUE	ID THAT SUCH ROUTE WILL BE INVALID SHOULD IT TRANSF	PIRE THA	CONDITION THAT IT HAS BEEN APPROVED AND ALLOCATED IN T THE ROUTE OR PORTION THEREOF WILL OR HAS CAUSED ORMATION SUPPLIED TO THE BOARD OR AS A RESULT OF AN E BOARD FOR CORRECTION.
12.2		MUST BE COVERED BY MOTOR VEHICLE INSURANCE AS W 200050592 - KWADWENGU TO ISIPINGO.	ELL AS F	PERSONAL LIABILITY INSURANCE
	STARTING POINT AT KWADWENGU PASS DWENGU HIGH SCHOOL ON YOUR RIGHT HAND SIDE CONTINUE AND PASS MID ILLOVO PRIMARY ON YOUR LEFT CONTINUE TO MYALUZA STORE ON YOUR RIGHT YOU WILL FIND A T JUNCTION FROM ISMONT THEN TURN LEFT TO KWAJABULA STORE TO ANOTHER T- JUNCTION THERE IS ROSEBANK AND RICHMOND AND ESTON THEN TURN RIGHT TO ESTON ROAD PASS CALTEX GARAGE ON YOUR RIGHT YOU WILL FIND MID ILLOVO POLICE STATION OPPOSITE OPPOSITE POLICE STATION THERE IS A SPAR SUPERMARKET PASS THE RIVER (MSUNDUZI RIVER) GOING STRAIGHT THERE IS A ROAD ON YOUR LEFT ESTON ROAD PASS D148 WHICH IS GOING STRAIGHT WITH ESTON ROAD UNTIL YOU REACH RICHMOND ROAD WHICH IS R624 (R56) TAKE RIGHT WHICH IS R624 YOU WILL FIND TANGSBURG ROAD WGICH IS R603 AND PASS D175 WHICH IS ON YOUR LEFT AND PASS GUINTREE STORE WHICH IS ON YOUR RIGHT IF YOU ARE GOING WITH KINGSBURG ROAD AND PASS EZIMWINI AT YOUR RIGHT HAND SIDE GO DOWN WITH TANGSBURG YOU WILL FIND D545 WHICH IS GOING TO EMAKHOLWENI AND TURN AT THE RING AND JOIN KINGSBURG ROAD AND CONTINUE AND TAKE D2174 AND PASS EPITLA HP SCHOOL AND PASS D174 WHICH IS AT YOUR RIGHT AND PASS L633 AT YOUR RIGHT AND ENTER WE TAKE NEW LOADS AT UMBUMBULU COURT AND WE PASS UMBUMBULU POLICE STATION PASS SIBUSISIWE HIGH SCHOOL AND PASS P740 AT YOUR RIGHT AND PASS DEPITLA HP SCHOOL AND PASS AT YOUR RIGHT AND PASS D838 WHICH TURNS AT YOUR RIGHT AND PASS D940 WHICH IS AT YOUR RIGHT WHICH IS AT YOUR RIGHT AND PASS D983 WHICH TURN S AT YOUR RIGHT AND PASS P740 AT YOUR RIGHT AND PASS D810 WHICH TURN S AT YOUR RIGHT AND PASS D983 WHICH TURN S AT YOUR RIGHT AND PASS P740 AT YOUR RIGHT AND PASS D810 WHICH IS AT YOUR RIGHT AND PASS P740 AT YOUR RIGHT AND PASS D810 WHICH IS AT YOUR RIGHT AND PASS P740 AT YOUR RIGHT AND PASS D810 WHICH TURN S AT YOUR RIGHT AND PASS SHICH IS GOING TO ISPINGO AND RETURN TO UMBUMBULU R603 AND PASS SFIC WENI POLICE STATION WHICH IS AT YOUR RIGHT AND PASS SHILL GARAGE WHICH IS AT YOUR LEFT AND ENTER M35 WHICH IS AND PASS SFIC WENI POLICE STATION WHICH IS AT YOUR RIGHT AND PASS SHELL GARAGE WHICH IS AT YOUR LE			
12.3	2209WC2209WC	00050594 - ISMONT TO ISIPINGO.		
	SCHOOL ON YO FIND A T-JUNCT ESTON THEN TI STATION THERE PASS D148 WHI (R56) TAKE RIGI STORE WHICH TANGSBURG R(AND TAKE D217 NEW LOAS AT L AND PASS D933 GOING TO ISIPII LOCATION AND GARAGE WHICH BP GARAGEAN	JUR LEFT ISMONT HIGH ON THE RIGHT CONTINUE TO KWAJA ION FROM ISMONT THEN TURN LEFT INTO KWAJABULA ST JINN RIGHT TO ESTON ROAD PASS CALTEX GARAGE ON YC E IS A SPAR SUPERMARKET PASS THE RIVER (MSUNDUZI R CH IS GOING STRAIGHT WITH ESTON ROAD UNTIL YOU RE/ HT WHICH IS R624 YOU WILL FIND TANGBURG ROAD WHICH IS ON YOU RIGHT IF YOU GOING WITH KINGSBURG ROAD A DAD YOU WILL FIND D545 WHICH IS GOING TO EMAKHOLWE 4 AND PASS EPITILA H.P SCHOOL AND PASS D2174 WHICH IMBUIMBULU COURT AND WE PASS UMBUMBULU POLICE S' WHICH TURN S AT YOUR RIGHT AND PASS D994 WHICH IS NGO AND RETURN TO UBUMBULU ROAS AND PASS EFOLWE PASS ENSIMBINI LOCATION WHICH IS AT YOUR RIGHT AND	ABULA C DRE TO UR RIGH IVER) GG ACH RIGI I IS R603 ND PASS NI AND IS AT YCC TATION F AT YOU NI POLIC CROSS NGO RAI	TURN AT THE RING AND JOIN KINGSBURG ROAD AND CONTINUE UR RIGHT AND PASS L633 AT YOUR RIGHT AND ENTER WE TAKE YASS SIBUSIWE HIGH SCHOOL AND PASS P740 AT YOUR RIGHT R RIGHT. WE LEAVE KINGSBURGH R603 AND TAKE M35 WHICH IS YE STATION WHICH IS AT YOUR LEFT AND PASS FOLWENI THE RIVER IZIMBOKODO AND PASS MALUKAZI AND PASS SHELL L OLD MAIN ROAD AND PASS KWAMAKHUTA ROAD M35 AND PASS

		transport Department: Transport Province of KwaZulu-Natal		GAZETTE LGKZNG28-2021-NOV REGION: ALL
1)	Application Nur	nber: APP0133815	2)	Gazette Number: LGKZNG28-2021-NOV
3)	Applicant: VB S ID NO. 52120457 Association: KV		4)	Applicant Address: SAPHUMELELA LP SCHOOL ADAMS MISSION KWAZULU-NATAL 4126
5)	Existing Licence ID NO. NOT APP	e Holder: NOT APPLICABLE PLICABLE	6)	Existing Licence Holder Address: NOT APPLICABLE
7)	Type of applicat	tion: NEW OPERATING LICENCE	8)	Operating Licence Number: LGKZN1103000436
9)	Vehicle Type: M	IINIBUS TAXI	10)	1 X 9-16 (SEATED) + 0 (STANDING)
11)	Region: NINGIZ	MU 1		
12.1	FROM KWAMAK KWAMAKHUTHA KWAMAKHUTHA TIOXIDE, EZIMB PRIMARY SCHO	A COMPREHENSIVE HIGH SCHOOL PASSING SIFISO SUPE A SPORTS GROUND PROCEED TO SECTION 19,20,21,22,23 OKODWENI PASSING KUSAKUSA PRIMARY SCHOOL, ZUZ	RMARKET PASSING UMQHUEL	TE WATER TURN RIGHT TO SECTION 9,10,11 TURN LEFT TO TO KWAMAKHUTHA COMPREHENSIVE HIGH SCHOOL PASSING GOSPEL CHURCH TURN RIGHT USING SOMPUKANE ROAD TO E HIGH SCHOOL, PASSING EKUHLENGI HOSPITAL, ORIENT SEED TO THE TAXI RANK IN PARDY ROAD, ISIPINGO, AND RETURN
12.2	FROM WADE ROK			DODHOUSE SUPERMARKET THEN TURN RIGHT M35, PASSING ENT PRIMARY SCHOOL IN LOTUS PARK STRAIGHT TO ISIPINGO
12.3	FROM KWAMAK	TO MOSS KOLNICK ROAD TURN LEFT TO LAVENDER GATI		D MAIN ROAD (M35), TURN TO AMANZIMTOTI ROAD TURN LEFT TO D INDUSTRIAL PARK AUNDE FACTORY AND RETURN ALONG THE

2		transport Department: Transport Province of KwaZulu-Natal		GAZETTE LGKZNG28-2021-NOV REGION: ALL
)	Application Nun	nber: APP0133934	2)	Gazette Number: LGKZNG28-2021-NOV
3)	Applicant: NW F ID NO. 80122057 Association: ISI		4)	Applicant Address: N 588 VUSI MTSHALI RD UMLAZI 4066
5)	Existing Licence ID NO: 55010806	e Holder: ZF MKHIZE 511082	6)	Existing Licence Holder Address: N610 UMLAZI T/SHIP DURBAN KWA-ZULU NATAL 4031
)	Type of applicat	tion: NORMAL TRANSFER	8)	Operating Licence Number: LGKZN1103000102
)	Vehicle Type: M		10)	1 X 15 (SEATED) + 0 (STANDING)
1)	Region: NINGIZ	MU 1		
2.1	FROM ISIPINGO LANE, LEFT INTO SYDNEY ROAD,	O OLD MAIN ROAD, RIGHT INTO PROSPECTION ROA INTO WARWICK AVENUE, RIGHT WEST STREET TO RIGHT INTO COMMERCIAL ROAD. LEFT INTO ALIWA	D (R102). LEFT I THEATRE LANE L STREET, LEFT	R AVENUE TURN LEFT INTO THOMAS LANE. RIGHT INTO CHURC NTO N2, LEFT INTO M4, LEFT INTO MOORE ROAD, RIGHT INTO TAXI RANK (Z) OR PROCEED ALONG WEST STREET, LEFT INTO INTO ORDINANCE ROAD, STRAIGHT INTO LEOPOLD STREET, SIPINGO FROM RANK 49 ON MARKET ROAD PROCEED ON
	MARKET ROAD,	PROCEED TO JOIN M4, LEFT N2, RIGHT INTO PROS NTO ISIPINGO TAXI RANK.1.2.	PECTON ROAD (R102), LEFT INTO OLD MAIN ROAD, RIGHT INTO ALEXANDRA
	MARKET ROAD, AVENUE, LEFT I ALTERNATE: FF TOYOTA MAIN G DRIVE, TURN AF	NTO ISIPINGO TAXI RANK.1.2. ROM ISIPINGO TAXI RANK, ALEXANDRA AVENUE PRI SATE, PROCEED ON PROSPECTON ROAD, LEFT INT ROUND AT SAPREF REFINERY GATES, AND PROCEE	OCEED AS PER I O JOYNER ROAD ED ON REFINERY	

ð		transport Department:		GAZETTE LGKZNG28-2021-NOV
5		Transport Province of KwaZulu-Natal		REGION: ALL
1)	Application Num	ber: APP0134001	2)	Gazette Number: LGKZNG28-2021-NOV
3)	Applicant: NW H ID NO. 80122057 Association: ISI		4)	Applicant Address: N 588 VUSI MTSHALI RD UMLAZI 4066
5)	Existing Licence ID NO. 55010806	Holder: ZF MKHIZE 11082	6)	Existing Licence Holder Address: N610 UMLAZI T/SHIP DURBAN KWA-ZULU NATAL 4031
7)	Type of applicat	ion: NORMAL TRANSFER	8)	Operating Licence Number: LGKZN1103000906
9)	Vehicle Type: M		10)	1 X 15 (SEATED) + 0 (STANDING)
11)	Region: NINGIZ	<i>I</i> U 1		
	LANE, LEFT INTO SYDNEY ROAD, FIELD STREET, F PROCEED TO M, MARKET ROAD, AVENUE, LEFT IN ALTERNATE: FR TOYOTA MAIN G DRIVE, TURN AR PROSPECTON R RANK1.3.	DOLD MAIN ROAD, RIGHT INTO PROSPECTION ROA NTO WARWICK AVENUE, RIGHT WEST STREET TO XIGHT INTO COMMERCIAL ROAD. LEFT INTO ALIWAI ARKET ROAD: RANK 49-OFFLOAD.1.1. RETURN ROU PROCEED TO JOIN M4, LEFT N2, RIGHT INTO PROSI ITO ISIPINGO TAXI RANK, ALEXANDRA AVENUE PR ATE. PROCEED ON PROSPECTON ROAD, LEFT INTO OUND AT SAPREF REFINERY GATES, AND PROCEE OAD, RIGHT INTO N2- AND PROCEED TO RANK 49 A	D (R102). LEFT II THEATRE LANE L STREET, LEFT JTEDURBAN TO PECTON ROAD (OCEED AS PER 1 O JOYNER ROAD D ON REFINERY AS PER ROUTE 1	R AVENUE TURN LEFT INTO THOMAS LANE. RIGHT INTO CHURCH NTO N2, LEFT INTO M4, LEFT INTO MOORE ROAD, RIGHT INTO TAXI RANK (2) OR PROCEED ALONG WEST STREET, LEFT INTO INTO ORDINANCE ROAD, STRAIGHT INTO LEOPOLD STREET, ISIPINGO FROM RANK 40 ON MARKET ROAD PROCEED ON R102), LEFT INTO OLD MAIN ROAD, RIGHT INTO ALEXANDRA ROUTE ONE TO TAXI RANK ON PROSPECTON ROAD OUTSIDE I, LEFT INTO THE EAST AVENUE ROAD. RIGHT INTO REFINERY DRIVE. RIGHT INTO THE EAST AVENUE, RIGHT INTO AND RETURN ALONG THE SAME ROUTE TO ISIPINGO TAXI
		E DURBAN TO ISIPINGO: FROM TAXI RANK ON THEA ET, LEFT INTO MARKET ROAD, JOIN M4, AND PROCE		INTO WEST STREET, LEFT INTO FIELD STREET, LEFT INTO TO ISIPINGO TAXI RANK.
12.2	1.PASSENGERS 2.ON THE IN BOI TAXI RANKS. 3.ON THE RETUV 4.ENTRY OR RAI SUPPLIED TO TH 5.WITHOUT HAV. ACT 22 OF 2000, BE SUPPLIED TO 6.AT RANKS, WI THE RANK, EXCI 7.RANK PERMIT TOWNS AND CIT 8.THE ALLOCATI GOOD FAITH AN CONFLICT DUE 1 ERROR. IN SUCH	IND TRIP TO DURBAN, NO PASSENGERS MAY BE P RN TRIP TO ISIPINGO, NO PASSENGERS MAY BE SE UKING ON PRIVATE PROPERTY IS NOT PERMITTED IE BOARD. NG ENTERED INTO AN AGREEMENT WITH OTHER (THE PICKING UP OR SETTING DOWN OF PASSENG ITHE BOARD. IETHER ON – STREET OR OFF – STREET, ONLY THE ISS VEHICLES MUST HOLD ELSEWHERE AT DESIG IS OR LETTERS OF AUTHORITY MUST BE PRODUCE IES. ON OF ANY ROUTE OR PORTION OF A ROUTE IS SL OT HAT SUCH ROUTE WILL BE INVALID SHOULD IT	ICKED UP EN RC IT DOWN UNTIL F WITHOUT WRITT OPERATORS ON ERS ON SUCH R E TAXIS THAT CA VATED HOLDING D IN RESPECT O IBJECT TO THE I TRANSPIRE THA ECT OR FALSE I TURNED TO THI	TEN PERMISSION OF THE LANDLORD, A COPY OF WHICH MUST BE A COMMON ROUTE, AS CONTEMPLATED BY SECTION 88(2)(B) OF OUTE IS NOT PERMITTED. A COPY OF SUCH AGREEMENT MUST IN BE ACCOMODATED IN THE DEMARCATED AREA MAY OCCUPY AREAS. JF ALL RANKS IN MUNICIPAL AREAS, IN PARTICULAR MAJOR CONDITION THAT IT HAS BEEN APPROVED AND ALLOCATED IN T THE ROUTE OR PORTION THEREOF WILL, OR HAS CAUSED NFORMATION SUPPLIED TO THE BOARD OR AS A RESULT OF AN E BOARD FOR CORRECTION.

	transport		GAZETTE	
- 7	Department:		LGKZNG28-2021-NOV	
4	Transport Province of KwaZulu-Natal		REGION: ALL	
1)	Application Number: APP0134074	2)	Gazette Number: LGKZNG28-2021-NOV	
3)	Applicant: MS MNGUNI ID NO. 5812275666082 Association: UMLAZI NORTH TAXI OWNERS ASSOCIATION	4)	Applicant Address: H 80 UMLAZI P O UMLAZI T/SHIP DURBAN KWA-ZULU NATAL 4066	
5)	Existing Licence Holder: NOT APPLICABLE ID NO. NOT APPLICABLE	6)	Existing Licence Holder Address: NOT APPLICABLE	
7)	Type of application: NEW OPERATING LICENCE	8)	Operating Licence Number: NOTAVAILABLE	
9)	Vehicle Type: MINIBUS	10)	1 X 15 (SEATED) + 0 (STANDING)	
11)	Region: NINGIZMU 2			
12.1	2202IR2001A900048800 - UMLAZI - UMLAZI TAXI RANK FROM APPROVED TAXI RANK UMLAZI STATION NORTH SIDE ALONG 3 MDAKANE ROAD BECOMING ROAD R1902, PICK AND 'DROP, TURN LE LEFT TO APPROVED TAXI RANK AT ALEXANDRA ROAD, LEFT INTO CF ROAD AND PROCEED TO UMLAZI TAXI RANK ALONG THE SAME ROU"	FT INTO PRINO	CE MCWAYIZENI AND TURN LEFT INTO ISIPINGO OLD MAIN ROAD	
12.2	2202IR2202IR00048885 - CHARTER SERVICE FROM UMLAZI NORTH TAXI RANK TO POINTS WITHIN THE PROVINCE	OF KWAZULU	NATAL AND RETURN. (NB ONLY FOR INDEFINITE PERMITS / OL)	
12.3	2202IR2202IR00048886 - CONDITIONS 1. ALL PASSENGERS WILL BE PICKED UP AND DROPPED OFF IN AREAS DESIGNATED BY THE MUNICIPALITY FOR SUCH PURPOSES2. NO PICK UP OF PASSENGERS WILL BE EFFECTED IN AREAS WHICH DO NOT FALL UNDER THE JURISDICTION OF THE ASSOCIATION SAVE PASSENGERS WHO ARE BEING CONVEYED DIRECTLY TO THE STARTING POINT3. ENTRY OR RANKING ON PRIVATE PROPERTY IS NOT PERMITTED WITHOUT THE WRITTEN PERMISSION OF THE LANDLORD, A COPY OF WHICH MUST BE SUPPLIED TO THE BOARD.4. WITHOUT HAVING ENTERED INTO AN AGREEMENT WITH OTHER OPERATORS ON A COMMON ROUTE AS CONTEMPLATED SECTION 88(2)(B) OF ACT 22 OF 2000, THE PICKING UP OR SETTING DOWN OF PASSENGERS ON SUCH ROUTE IS NOT PERMITTED. A COPY OF SUCH AGREEMENT MUST BE SUPPLIED TO THE BOARD.5. AT RANKS, WHETHER ON STREET OR OFF STREET, ONLY THE TAXIS THAT CAN BE ACCOMMODATED IN THE DEMARCATED AREA MAY OCCUPY THE RANK. EXCESS VEHICLES MUST HOLD ELSEWHERE.6. NOLY CIKING UP OR SETTING DOWN OF PASSENGERS PERMITTED ON ROUTE 5 ALONG THE WESTERN FREEWAY (N3) AND THE MIS ETHER WAY.			
12.4	2202IR2395FB00048882 - UMLAZI - SWANFIELD ROAD (ASHLEY).			
	FROM APPROVED TAXI RANK UMLAZI STATION NORTH SIDE SOKESI DINGANE LEFT SIBUSISO MDAKANE ROAD BECOMING ROAD R1902 F MSHIYENI MEMORIAL HOSPITAL TURN LEFT TO R102 UMBILO ROAD, TURN LEFT INTO M13 AND TURN LEFT INTO RICHMOND ROAD, TURN INTO ALEXANDRA ROAD TO APPROVED TAXI STOP IN SWANFIELD RO RANK IN REVERSE.	PICK 'N DROP T BEREA ROAD RIGHT INTO A	URN LEFT MANGOSUTHU HIGHWAY PICK 'N DROP PRINCE AND PROCEED INTO AND ALONG THE WESTERN FREEWAY (N3) LEXANDRA ROAD, CLARK ROAD RIGHT INTO MOSS ROAD RIGHT	
12.5	2202IR239BKG00048881 - UMLAZI - R102 DURBAN INT. M30 UMLAZI OF FROM APPROVED TAXI RANK UMLAZI STATION NORTH SIDE SOKESII BACK INTO KING DINGANE LEFT INTO SIBUSISO MDAKANE ROAD BEC TURN LEFT INTO ISIPINGO OLD MAIN ROAD, TURN RIGHT INTO RANA AREA, PICK - UP AND SET DOWN AND RETURN TO UMLAZI NORTH TA	MBONE RÒAD COMING ROAD ROAD, TURN I	TURN LEFT KING DINGANE, BORABORA ROAD TURN AROUND R1902 PICK 'N DROP, TURN LEFT INTO PRINCE MCWAHYENZI AND RIGHT INTO R102 TURN LEFT INTO PROSPECTION INDUSTRIAL	
12.6	2202IR239IVY00048878 - UMLAZI TO QUEEN STREET			
	FROM APPROVED TAXI RANK UMLAZI STATION NORTH SIDE INTO SOKESIMBONE ROAD LEFT INTO KING DINGANE BORABORA TURN AROUND TO KING DINGANE, LEFT INTO SIBUSISO MDAKANE ROAD R1902 PICK N' DROP LEFT INTO MANGOSUTHU HIGH WAY PICK 'N DROP LEFT INTO PRINCE MSHIYENI MEMORIAL HOSPITAL, BACK TO MANGOSUTHU HIGHWAY, LEFT INTO R102, RIGHT INTO M4, LEFT INTO MOORE ROAD RIGHT INTO WARWICK AVENUE, TURN RIGHT TO WEST STREET DROP PASSENGERS ALONG WEST STREET RIGHT INTO POINT ROAD RIGHT INTO FISHER STREET, RIGHT INTO SHEPSTONE STREET, LEFT INTO PINE STREET, RIGHT INTO FIELD STREET, LEFT INTO QUEEN STREET TAXI RANK AND PROCEED TO QUEEN STREET RANK.			
	OR			
	FROM QUEEN STREET, RIGHT INTO RUSSELL STREET, LEFT INTO LE THE ENGLISH MARKET, AND PROCEED TO THE TAXI RANK.	OPOLD STREE	T, LEFT INTO MARKET ROAD, INTO THE SERVICE ROAD BEHIND	
	RETURN			
	FROM QUEEN STREET TAXI RANK, RIGHT INTO RUSSELL STREET, LE LEFT INTO MOORE ROAD, INTO INKOSI ALBERT LUTHULI FREEWAY (I	M4), AND PROC	EED TO UMLAZI ALONG THE FORWARD ROUTE IN REVERSE.	
	FROM WARWICK AVENUE TAXI RANK, LEFT INTO WEST STREET, RIG LUTHULI FREEWAY (M4), AND PROCEED TO UMLAZI ALONG THE FOR THE INWARD JOURNEY AND NO DROPPING OFF ON THE OUTWARD J	WARD ROUTE		
12.7	2202IR239QA300048879 - UMLAZI- DALTON ROAD (INANDA NU).			
	FROM APPROVED TAXI RANK UMLAZI STATION NORTH SIDE SOKESII INTO SIBUSISO MDAKANE ROAD BECOMING ROAD R1902, PICK 'N DR SARNIA ROAD PASS ROSSBURGH, RIGHT TURN UMBILO ROAD RIGH STOP IN DALTON ROAD. RETURN. FROM DALTON ROAD, TURN RIGHT INTO WILLIAMS ROAD, INTO SYD	OP, JOINING S TURN GALE S NEY ROAD, INT	OUTH COAST ROAD, EDWIN SWALES VC DRIVE, M7 RIGHT INTO TREET TURN RIGHT INTO DALTON ROAD TO APPROVED TAXI O SARNIA, UMBILO ROAD, INTO EDWIN SWALES VC DRIVE (M7),	
	RIGHT INTO SOUTH COAST ROAD, INTO MANGOSUTHU HIGHWAY (M: FORWARD ROUTE IN REVERSE TO UMLAZI TAXI RANK AT UMLAZI ST.			

	transport Department: Transport Province of KwaZulu-Natal		GAZETTE LGKZNG28-2021-NOV REGION: ALL	
1)	Application Number: APP0134091	2)	Gazette Number: LGKZNG28-2021-NOV	
3)	Applicant: E NGCONGO ID NO. 6011115589088 Association: M.N.R (UMLAZI WEST) TAXI ASSOCIATION	4)	Applicant Address: G1393 UMLAZI T/SHIP UMTHOMBOTHI STREET UMLAZI 4066	
5)	Existing Licence Holder: NOT APPLICABLE ID NO. NOT APPLICABLE	6)	Existing Licence Holder Address: NOT APPLICABLE	
7)	Type of application: NEW OPERATING LICENCE	8)	Operating Licence Number: LGKZN1203001189	
9)	Vehicle Type: MINIBUS TAXI	10)	1 X 9-16 (SEATED) + 0 (STANDING)	
11)	Region: NINGIZMU 2			
12.1	220BG92206LS00192412 - CORNER OF NGQWELE ROAD AND UKHOZI ROAD	UMLAZ	STATION? DURBAN (ALTERNATIVE).	
	FROM THE CORNER OF NGWELE ROAD AND UKHOZI ROAD (UMLAZI STATI INTO ROAD 1403, INTO ROAD 1203, RIGHT INTO ROAD NO 1204 AND PROCE HIGHWAY INTO M4 INTO WEST STREET RIGHT INTO TO POINT ROAD, RIGH STREET TO PINE STREET OR UNIVERSITY AVENUE TAXI RANK, LOAD AND	ED TO E IT INTO E RETURN	ZINDONGENI OFF LOAD AND LOAD LEFT INTO MANGOSUTHU AY TERRACE, RIGHT INTO SHEPTONE STREET, LEFT INTO PINE IN REVERSE.	
12.2	220BG9220BGB00192413 - CORNER OF NQWELE ROAD AND UKHOZI ROAD	UMLAZI	STATION - DALTON ROAD TAXI RANK.	
	FROM THE CORNER OF NGWELE ROAD AND UKHOZI ROAD (UMLAZI STATI INOT ROAD 1204, LEFT INTO ROAD 1203, INTO ROAD 1403, LEFT INTO PHIL TO EZINDONGENI OFF LOAD AND LOAD, LEFT INTO MANGOSUTHU HIGHW. INTO SOUTH COAST ROAD INTO EDWIN SWALES VC DRIVE, INTO UMBILO I ROAD TO DALTON TAXI RANK ALTERNATIVELY SOUTH COAST ROAD, WISL ROAD/SYDNEY ROAD TO DALTON TAXI RANK,LOAD AND RETURN IN REVER	a nídwai ay into Road, g .ey roai	NDWE ROAD, LEFT INTO MANGOSUTHU HIGHWAY AND PROCEED M4(SOUTHERN FREEWAY) LEFT INTO EDWIN SWALES OFF RAMP, ALE STREET, MOORE ROAD, RIGHT INTO SYNEY ROAD/WILLIAMS	
12.3	220BG92202JH00192415 - CORNER OF NQWELE ROAD AND UKHOZI ROAD	JMLAZIS	STATION - CLAIRWOOD.	
	FROM THE CORNER OF NGWELE ROAD AND UKHOZI ROAD (UMLAZI STATI ROAD INTO MUGABE ROAD, RIGHT INTO SOUTH SPINAL ROAD PROCEED 1	O ÚMLA	ZI CC.	
	RETURN ALONG SOUTH SPINAL ROAD, LEFT INTO MUGABE ROAD INTO SIN INTO ROAD 1204 AND PROCEED TO EZINDONGENI OFL CADA ND LOAD. IN INTO PENDLEBURY ROAD, RIGHT INTO LEICHESTER ROAD, LEFT INTO KEN ROAD, INTO ROLAND CHAMPAN DRIVE, RETURN IN REVERSE.	NTO MAN	IGOSUTHU HIGHWAY, LEFT INTO OLD SOUTH COAST ROAD, LEFT	
12.4	220BG9220BGC00192418 - CORNER OF NGQWELE ROAD AND UKHOZI ROA	D UMLAZ	I STATION - BLUFF.	
	FROM THE CORNER OF NGWELE ROAD AND UKHOZI ROAD (UMLAZI STATI INTO ROAD NO 403 RIGHT INTO VENI YENI ROAD, RIGHT INTO SOLOMON M HIGHWAY MA(SOUTHERN FREEWAY), HIMALAYS OFF RAMP INTO SERVICE INN ROAD AND PROCEED RIGHT INTO TARA ROAD INTO WESLEY ROAD, LE PROCEED TO SOUTH COAST ROAD, LEFT INTO SOUTH COAST ROAD RIGH PER FORWARD ROUTE IN REVERSE.CONDITION: NO PICKING UP OF PASS	IAHLANG S ROAD EFT INTC T INTO N	IU ROAD, LEFT INTO MANGOSUTHU HIGHWAY, MANGOSUTHU RIGHT INTO DURANTA ROAD, LEFT INTO TARA ROAD, INTO GRAYS I LIGHT HOUSE ROAD, LEFT INTO BLUFF ROAD (M16), AND IANGOSUTHU HIGHWAY AND PROCEED TO THE STARING POINT AS	
12.5	220BG92202JB00192419 - CORNER OF NQWELE ROAD AND UKHOZI ROAD U	JMLAZI S	TATION – JACOBS.	
	FROM THE CORNER OF NGWELE ROAD AND UKHOZI ROAD (UMLAZI STATION) ALONG NGQWELE ROAD LEFT INTO ROAD NO 804, INTO ZIHLAHLA ROAD, RIGHT INTO UKHOZI ROAD, LEFT INTO MANGOSUTHU HIGHWAY AND PROCEED TO CORNER OF ROAD NO 1202 AND MANGOSUTHU HIGHWAY (EZINDONGENI) OFFLOAD AND LOAD, INTO MANGOSUTHU HIGHWAY, M4(SOUTHERN FREEWAY), HIMALAYAS ROAD OFF RAMP, RIGHT INTO DURANTA ROAD, LEFT INTO LANSDOWNE ROAD, RIGHT INTO LERWICK ROAD, LEFT INTO CHAMBERLAIN ROAD, LEFT INTO BLUFF ROAD, LEFT INTO SOUTH COAST ROAD AND RETURN ALONG THE SAME ROUTE. 11.B. JACOBS VIA WEMA: MANGOSUTHU HIGHWAY, SOUTH COASTS ROAD, RIGHT INTO HIMALAYAS ROAD AND CONTINUE AS PER ROUTE (A) ABOVE.			
12.6	220BG92206RK00192420 - CORNER OF NQWELE ROAD AND UKHOZI ROAD			
	FROM THE CORNER OF NGWELE ROAD AND UKHOZI ROAD (UMLAZI STATI PROCEED TO CORNER OF ROAD 1202 AND MANGOSUTHU HIGHWAY(EZINI N3 (WESTERN FREEWAY), M13, LEFT INTO EDEN ROAD OFF RAMP, RIGHT ROAD, LEFT INTO SHEPSTONE ROAD, RIGHT INTO CROMPTON ROAD, RIGI THE SAME ROUTE IN REVERSE.	DONGEN	I) OFF LOAD AND LOAD, MANGOSUTHU HIGHWAY, N2 FREEWAY, APLETON ROAD, LEFT INTO OLD MAIN ROAD, RIGHT INTO ESCOM	
12.7	220BG92206L700192421 - CORNER OF NQWELE ROAD AND UKHOZI ROAD U	JMLAZI S	TATION, SPRINGFIELD PARK.	
	FROM THE CORNER OF NGWELE ROAD AND UKHOZI ROAD (UMLAZI STATI INTO JOSIAH DLAMINI ROAD, INTO ROAD 1102, LEFT INTO ROAD 1103, RIGI OFFLOAD AND LOAD PROCEED FROM MANGOSUTHU HIGHWAY INTO ANS AREA, DROPPING OFF PASSENGERS AND PICKING UP AT DESIGNATED TA SEACOW LAKE TO INANDA ROAD (M21) AT ROCHDALE PARK INTERSECTIO UMLAZI ALONG THE SAME ROUTE IN REVERSE. CONDITIONS: NO PASSENGER MAY BE PICKED UP AT SPRINGFIELD PARK DESTINED FOR UMLAZI.	HT ÍNTO ALONG I XI STOP N TURN	MANGOSUTHU HIGHWAY AND PROCEED TO EZINDONGENI, 42, RIGHT INTO INANDA ROAD (M21) TO SPRINGFIELD INDUSTERIAL 5 AND TURN LEFT INTO SEACOW LAKE ROAD AND RETURN ALONG RIGHT INTO INANDA ROAD, LEFT ONTO N2 AND RETURN TO	
12.8	220BG92206RK00192422 - CORNER OF NGQWELE ROAD AND UKHOZI ROAD	D UMLAZ	I STATION - ALTERNATIVE PINETOWN.	
	FROM CORNER OF NGQWELE ROAD ND UKHOZI ROAD (UMLAZI STATION), JASIAH DLAMINI ROAD, RIGHT INTO MPEVU ROAD, LEFT INTO ROAD 10807 INTO SINQANDU ROAD AND RETURN ALONG ISINQANDU ROAD INTO SOQA INTO ROAD 103, RIGHT INTO MANGOSUTHU HIGHWAY AND PROCEED TO FREEWAY), M13, LEFT EDEN ROAD OFF RAMP, RIGHT INTO STAPLETON RK INTO HILL STREET AND PROCEED TO THE TAXI RANK AND RETURN ALONG	'5 AND R LABA A\ EZINDO DAD, LEF	ETURN, LEFT INTO MPEVU ROAD, LEFT INTO SOQALABA AVENUE /ENUE, RIGHT INTO MPEVU ROAD, RIGHT INTO ROAD 1002, LEFT /GENI, OFFLOAD AND LOAD, N2 FREEWAY, N3(WESTERN T INTO OLD MAIN ROAD, LEFT INTO CROMPTON STREET, RIGHT	

		transport		
1		Transport		LGKZNG28-2021-NOV
	ALLE SUIT	Province of KwaZulu-Nat	al	REGION: ALL
12.9	220BG92206R40	0192423 - CORNER OF NGQWELE RC	OAD AND UKHOZI ROAD UMLAZI STATIO	N - WESTMEAD (PINETOWN).
	PROCEED TO E ROAD, RIGHT IN ROAD, INTO OLI	ZINDONGENI OFFLOAD AND LOAD. N ITO ALBERT ROAD, LEFT INTO ALEXA	12 FREEWAY, N3 (WESTERN FREEWAY), ANDRA ROAD, LEFT INTO TRAFFORD RO ON STREET, RIGHT INTO HILL STREET A	WELE ROAD INTO ROAD 1103, LEFT INTO ROAD 1024 AND , RIGHT INTO RICHMOND ROAD, LEFT INTO WESTMEAD DAD, RIGHT INTO GILLITS ROAD, LEFT INTO RICHMOND IND PROCEED TO TAXI RANK AND PROCEED TO TAXI RANK
12.10	220BG9220BG50	00192407 - CORNER OF NGQWELE RC	DAD AND UKHOZI ROAD UMLAZI STATIC	DN - EMAWELENI.
	RIGHT INTO UKI	HOZI ROAD LEFT INTO MANGOSUTHU OFF LOAD AND LOAD TURN LEFT IN	J HIGHWAY AND PROCEED TO CORNER	LE ROAD LEFT INTO ROAD 804 INTO ZIHLAHLA ROAD R OF ROAD 1202 AND MANGOSUTHU HIGHWAY MAWELENI AND RETURN TO UMLAZI STATION ALONG OF
12.11	220BG9220BGA0	00192408 - CORNER OF NQWELE ROA	AD AND UKHOZI ROAD UMLAZI STATION	I - EMSHIYENI HOSPITAL.
	PROCEED TO C	ORNER OF ROAD NO 1202 AND MAN	GOSUTHU HIGHWAY (EZIŃDONGENI) OF	OZI ROAD TURN LEFT INTO MANGOSUTHU HIGHWAY AND FF LOAD AND LOADTURN LEFT INTO THE ROAD LEADING JMLAZI STATION ALONG ANY OF THE ROUTE BELOW.
12.12	220BG9220BG60	0192409 - CORNER OF NGQWELE RC	DAD AND UKHOZI ROAD UMLAZI STATIC	DN - EZIMBUZINI.
	INTO JOSAIH DL OFF LOAD AND	AMINI ROAD, INTO ROAD NO 1102 LE LOAD TURN RIGHT INTO VENI YENI F	EFT INTÒ ROAD NO 1103 RÌGHT INTO MA	WELE ROAD RIGHT INTO MANGOSUTHU HIGHWAY LEFT ANGOSUTHU HIGHWAY AND PROCEED TO EZINDONGENI TH COAST ROAD TO REUNION STATION TO DROP OFF CEED TO EZIMBUZINI TAXI RANK.
12.13	220BG921004R0	0192410 - CORNER OF NQWELE ROA	D AND UKHOZI ROAD UMLAZI STATION	- DURBAN (PINE STREET TAXI RANK).
	JOSIAH DLAMIN INTO SIQANDU I ROAD 1103 RIGI	I ROAD RIGHT INTO MPEVU ROAD LE ROAD AND RETURN ALONG SINQANE	EFT INTÒ ROAD NO 108075 AND RETURI DU INTO SOQALABA AVENUE RIGHT INT	OZI ROAD RIGHT INTO MANGOSUTHU HIGHWAY LEFT INTO N LEFT TO MPEVU ROAD LEFT INTO SOQALABA AVENUE 'O MPEVU ROAD RIGHT INTO ROAD NO 1002 LEFT INTO AD AND LOAD TURN INTO THE M4 RIGHT INTO WEST
12.14	220BG921004R0	0192411 - CORNER OF NGQWELE RC	OAD AND UKHOZI ROAD UMLAZI STATIO	N - DURBAN (UNIVERSITY AVENUE TAXI RANK)
	EZINDONGENI C	OFFLOAD AND LOAD TURN INTO M4 L		WELE ROAD LEFT INTO ROAD NO 1204 AND PROCEED TO ENUE, ALICE STREET RIGHT INTO GREY STREET, PINE AXI RANK.
12.15	220BG9239BJZ0	0192416 - CORNER OF NQWELE ROA	D AND UKHOZI ROAD UMLAZI STATION	- SOUTH COAST ROAD
	ROAD, LEFT INT INTO MAPHUTH AND PROCEED	O MQANGALA ROAD, RIGHT INTO MA A ROAD AND RETURN ALONG NAPHU TO EZINDONGENI OFFLOAD AND LOA	APHUTHÀ ROAD AND RETÚRN ALONG M JTHA ROAD, RIGHT INTO MABHUDA RO AD INTO MANGOSUTHU HIGHWAY, OLD	WELE ROAD INTO ROAD 1103,RIGHT INTO MABHUDA IAPHUTHA ROAD, LEFT INTO MQANGALA ROAD, RIGHT AD, RIGHT INTO ROAD NO 1103, LEFT INTO ROAD NO 1204 SOUTH COAST ROAD, SOUTH COAST ROAD, RIGHT INTO IWAY TO UMLAZI,RETURN IN REVERSE.
	RESTRICTION: N COAST ROAD.	NO PICKING UP OF PASSENGERS WIT	THIN THE MONTCLAIR AREA FROM ENT	ERING PENDLEBURY ROAD UNTIL REACHING SOUTH

*		transport		
2		transport Department:		GAZETTE
		Transport		
	ALGERHAUP SAUK	Province of KwaZulu-Natal		REGION: ALL
1)		nber: APP0134170	2)	Gazette Number: LGKZNG28-2021-NOV
3)	Applicant: NE J ID NO. 65101303		4)	Applicant Address: LOT 10450 LOT 9462
	Association: SC ASSOCIATION	OUTH & NORTH BEACH ADDINGTON TAXI		ILLOVU TOWNSHIP WINKELSPRUIT 4126
5)	Existing Licence ID NO. NOT APP	a Holder: NOT APPLICABLE PLICABLE	6)	Existing Licence Holder Address: NOT APPLICABLE
7)	Type of applicat	ion: NEW OPERATING LICENCE	8)	Operating Licence Number: NOTAVAILABLE
9)	Vehicle Type: M		10)	1 X 14 (SEATED) + 0 (STANDING)
11)	Region: DURBA			
12.1	FROM RANK (1 STREET PICK U SIMELANE PICK PICK UP AND DF TRIP FROM BER PIXLEY KASEME	P DROP, LEFT INTO BOSCOMBE PLACE AND ONTO MON UP AND DROP OFF, ONTO DAVID WEBSTER, INTO STEV ROP OFF, LEFT INTO KING DINIZULU ROAD PICK UP AND EA ROAD TO RANK 112 A ADDINGTON HOSPITAL FROM	T INTO RUT TY NAICKER E BIKO ROA DROP OFF BEREA ROA NTO BELL S	HERFORD STREET PICK AND DROP, RIGHT INTO GILLESPIE , PICK UP AND DROP ALONG THE WAY, RIGHT INTO STALWART D, PICK UP AND DROP OFF. LEFT INTO BOTANIC GARDENS ROAD OPPOSITE BEREA CENTRE ON KING DINIZULU ROAD. RETURN D (KING DINIZULU ROAD) OPPOSITE BEREA CENTRE, ONTO IREET, LEFT INTO PRINCE STREET RIGHT INTO SOUTH BEACH L. PICKING UP AND DROPPING OFF ALONG THE WAY.
12.2	2206LS2206LS00	142039 - BLUE LAGOON 112C TO BEREA ROAD THROU	GH ST ANDR	EWS.
	INTO ARGYLE, L SOMTSEU ROAL PLAYFAIR, RIGH INTO ST ANDRE	EFT INTO PLAYFAIR ROAD, RIGHT INTO SANDOWN ROA D, RIGHT INTO PLAYFAIR LEFT INTO K E MASINGA ROAD IT INTO DR. PRIXLEY KASEME ROAD, LEFT INTO MAHAT	nd, pick up / , right into Ma ghandi, Then left i	STOP, PICK UP AND DROP OFF, LEFT INTO SNELL PARADE, RIGHT AND DROP OFF, LEFT INTO SOL HARRIS CRESCENT, LEFT INTO D BOSCOMBE, LEFT INTO GILLESPIE STREET, RIGHT INTO RIGHT INTO ANTON LEMBEDE, LEFT INTO BROAD STREET, RIGHT NTO JOSEPH NDULI, LEFT INTO ANTO LEMBEDE STREET, ONTO EAS.
	RIGHT INTO PAR STOP FOR PICK WAY, LEFT INTO SOMTSEU ROAL INTO SNELL PAR	RK STREET PICK UP AND DRÒP OFF, RIGHT INTO ALEXA UP'S AND DROP OFF'S, LEFT INTO JOSEPH NDULI STF) GILLESPIE STREET, RIGHT INTO BOSCOMBE PLACE, LI), RIGHT INTO SOL HARRIS CRESCENT, RIGHT INTO SA'	NDER STRE REET, RIGHT EFT INTO K.E NDOWN ROA	ROP OFF, RIGHT INTO PARK STREET PICK UP AND DROP OFF, ET, LEFT INTO ST ANDREWS STREET, STOP AT THE DESIGNATED INTO DR PIXLEY KASEME DROP OFF AND PICK UP ALONG THE E MASINGA ROAD, RIGHT INTO PLAYFAIR ROAD, LEFT INTO D, LEFT INTO PLAYFAIR ROAD, RIGHT INTO ARGYLE ROAD, LEFT I RIGHT INTO SNELL PARADE, LEFT INTO RANK 112C. PICKING UP
	ALTERNATIVE ROUTE FROM 112C BLUE LAGOON THROUGH PINE STREET TO BEREA ROAD (KING DINIZULU)FROM RANK 112C ON SNELL PARADE, INTO SUN COAST CASINO THE DESIGNATED STOP, PICK UP AND DROP OFF, LEFT INTO SNELL PARADE, RIGHT INTO ARGYLE, LEFT INTO PLAYFAIR ROAD, RIGHT INTO SANDOWN ROAD, PICK UP AND DROP OFF, LEFT INTO SOL HARRIS CRESCENT, LEFT INTO SOMTSEU ROAD, RIGHT INTO PAYFAIR, LEFT INTO KE MASINGA ROAD, RIGHT INTO BOSCOMBE, ONTO MONTY NAICKER STREET, RIGHT INTO JOSEPH NDULI STREET, LEFT INTO DAVID WEBSTER STREE RIGHT INTO JULUS NYERERE AVENUE, ONTO CENTENARY ROAD, LEFT INTO STEVE BIKO ROAD , LEFT INTO BOTANIC GARDENS ROAD, LEFT INTO KING DINIZULU, DROPPING OFF ALONG THE WAY.			
				(KASEME, LEFT INTO GILLESPIE STREET, RIGHT INTO BOSCOMBE A ROAD, RIGHT INTO PLAYFAIR ROAD, LEFT INTO SOMTSEU, RIGHT
12.3	2206LS2206LS00	142041 - RANK 112B BEREA ROAD TO 112A ADDINGTO	N HOSPITAL	
	ALEXANDER ST STREET, RIGHT LEFT INTO PRIN	REET, LEFT INTO ST ANDREWS STREET, STOP AT THE I INTO DR. PIXLEY KASEME DROP OFF AND PICK UP ALO	DESIGNATED	IT INTO PARK STREET PICK UP AND DROP OFF, RIGHT INTO S STOP FOR PICK UPS AND DROP OFFS, LEFT INTO JOSEPH NDULI Y, RIGHT INTO MAHATMA GHANDI ROAD, THEN LEFT BELL STREET NE TERRACE, ONTO RANK 112A ADDINGTON HOSPITAL. PICK UP
	STREET PICK A AVENUE, PICK U LEFT INTO KING	ND DROP, LEFT INTO DR. PIXLEY KASEME, LEFT INTO M JP AND DROP OFF, LEFT INTO M.L SULTAN, LEFT INTO S DINIZULU ROAD PICK UP AND DROP OFF OPPOSITE BE	AHATMA GH STEVE BIKO, REA CENTR	TO RUTHERFORD STREET PICK AND DROP, RIGHT INTO GILLESPIE ANDI, RIGHT INTO ANTON LEMBEDE, RIGHT INTO JULIUS NYERERE LEFT INTO BOTANIC GARDENS ROAD PICK UP AND DROP OFF, E ON BEREA ROAD (KING DINIZULU ROAD).
12.4	FROM RANK 112 ALEXANDER ST RIGHT INTO DR K.E MASINGA R LEFT INTO PLAY	REET, LEFT INTO ST ANDREWS STOP AT THE DESIGNAT PIXLEY KASEME DROP OFF AND PICK UP ALONG THE W DAD, RIGHT INTO PLAYFAIR ROAD, LEFT INTO SOMTSEL	D DROP OFF TED STOP FO VAY, LEFT IN J ROAD, RIG	RIGHT INTO PARK STREET PICK UP AND DROP OFF, RIGHT INTO DR PICK UPS AND DROP OFFS, LEFT INTO JOSEPH NDULI STREET, TO GILLESPIE STREET, RIGHT INTO BOSCOMBE PLACE, LEFT INTO HT INTO SOL HARRIS CRESCENT, RIGHT INTO SANDOWN ROAD, RIGHT INTO DESIGNATED STOP AT SUNCOAST CASINO, THEN
	INTO ARGYLE, L SOMTSEU ROAL PLAYFAIR RIGH INTO ST ANDRE	EFT INTO PLAYFAIR ROAD, RIGHT INTO SANDOWN ROA D, RIGHT INTO PLAYFAIR, LEFT INTO K.E MASINGA ROAD T INTO DR. PIXLEY KASEME ROAD, LEFT INTO MAHATM/	D, PICK UP / D, RIGHT INT A GHANDI, R LEFT INTO J	STOP, PICK UP AND DROP OFF, LEFT INTO SNELL PARADE, RIGHT AND DROP OFF, LEFT INTO SOL HARRIS CRESCENT LEFT INTO O BOSCOMBE, LEFT INTO GILLESPIE STREET, RIGHT INTO IGHT INTO ANTON LEMBEDE, LEFT INTO BROAD STREET, RIGHT IOSEPH NDULI, LEFT INTO ANTON LEMBEDE STREET, RIGHT INTO 112B.

×.		transport		CAZETTE
23		Department:		GAZETTE
2		Transport		LGKZNG28-2021-NOV
-		Province of KwaZulu-Natal		REGION: ALL
1)	Application Nur	nber: APP0133948	2)	Gazette Number: LGKZNG28-2021-NOV
3)	Applicant: H.B L ID NO. 83021350 Association: AL		4)	Applicant Address: 28 RETREAT STREET WENTWORTH DURBAN 4052
5)	Existing Licence ID NO. 64100750	e Holder: SC COTTON D95088	6)	Existing Licence Holder Address: NO 3 CECIELIAHOF 105 SCHOOL ROAD BLUFF 4052
7)	Type of applicat	tion: NORMAL TRANSFER	8)	Operating Licence Number: LGKZN1303001260
9)	Vehicle Type: M		10)	1 X 13 (SEATED) + 0 (STANDING)
11)	Region: DURBA	N CENTRAL		
12.1	2202JE21004R00	0053150 - WENTWORTH TO DURBAN METRO		
	FROM WENTWO AVENUE, LEFT I HIGHBURY ROA ROAD, RIGHT IN RIGHT INTO AM AUSTERVILLE D ROAD, INTO JAC LEFT INTO THE OR 1.1. RIGHT INTO	NTO OCEANDALE ROAD, RIGHT INTO TREASURE BEACH RO D, INTO QUALITY STREET, LEFT INTO OGLE ROAD, RIGHT IN ITO AMOORA ROAD, RIGHT INTO CYCAS ROAD, RIGHT INTO OORA ROAD, INTO OLIVE GROVE, RIGHT INTO IXORA ROAD RIVE, INTO CHAMBERLAIN ROAD, LEFT INTO BLUFF ROAD, COBS ROAD, INTO BLAMEY ROAD, RIGHT INTO THE ON-RAM OFF-RAMP TO MOORE ROAD, ALONG MOORE ROAD, RIGHT	MAD, RIG NTO RET WHITEH , RIGHT LEFT INT P TO TH INTO W	AL ROAD, LEFT INTO FIELD STREET, RIGHT INTO PRINCE EDWARD
12.2	2202JE21004R00	0053155 - RANK NO.53B IN WARWICK AVENUE TO ADDINGTO	N HOSP	ITAL AND RETURN.
	WEST STREET, LEFT INTO ERSE	RIGHT INTO POINT ROAD, LEFT INTO SOUTH BEACH AVENU	E/BELL	INTO MARKET LINK ROAD, RIGHT INTO MARKET ROAD, LEFT INTO STREET - LEFT INTO PRINCE STREET, INTO GILLESPIE STREET 2D STREET, RIGHT INTO GILLESPIE STREET - LEFT INTO WEST VARWICK AVENUE, INTO RANK 53B IN WARWICK AVENUE.
12.3	2202JE21004R00	0053153 - CITY TO WENTWORTH		
	RETURN JOURN 2.1 RETURN RO	IEY FROM EACH RANK - CITY TO WENTWORTH UTE NO.1.		
	INTO THE ON-RA STREET, RIGHT GROVE, INTO AI INTO AMOORA F QUALITY STREE	AMP TO THE SOUTHERN FREEWAY (M4), ALONG THE SOUTI INTO AUSTERVILLE BRIVE, LEFT INTO VICTOR LAWLER RO, MOORA ROAD, LEFT INTO CROTON ROAD, RIGHT INTO WIES ROAD, LEFT INTO TARA ROAD, LEFT INTO ALABAMA ROAD, F T, INTO HIGHBURY ROAD, RIGHT INTO NERRISA ROAD, RIG	HERN FR AD, INTC ST ROAD RIGHT IN HT INTO	NTO GARDINER STREET, RIGHT INTO VICTORIA EMBANKMENT, REEWAY, LEFT INTO JACOBS OFF-RAMP, LEFT INTO QUALITY ARALIA CRESCENT, LEFT INTO IXORA ROAD, LEFT INTO OLIVE D, RIGHT INTO WHITEHEAD ROAD, LEFT INTO CYCAS ROAD, LEFT ITO RETREAT STREET, LEFT INTO OGLE ROAD, RIGHT INTO MARINE DRIVE, LEFT INTO TREASURE BEACH ROAD, LEFT INTO ROAD, LEFT INTO ST. GERAN GROVE, TO THE END POINT AT
	RETURN ROUTE	E NO.2.		
	MOORE ROAD, RAMP, ALONG J INTO QUALITY S INTO OLIVE GRO ROAD, LEFT INT INTO QUALITY S	INTO THE ON-RAMP TO THE SOUTHERN FREEWAY (M4), AL ACOBS ROAD, INTO BALFOUR ROAD, LEFT INTO PHILLIP FR STREET, RIGHT INTO AUSTERVILLE DRIVE, LEFT INTO VICTO DVE, INTO AMOORA ROAD, LEFT INTO CROTON ROAD, RIGH O AMOORA ROAD, LEFT INTO TARA ROAD, LEFT INTO ALAB STREET, INTO HIGHBURY ROAD, RIGHT INTO NERRISA ROAD	DNG THE AME STI R LAWL IT INTO \ AMA RO D, RIGHT	AD, RIGHT INTO MARKET ROAD, INTO WILLIAMS ROAD, LEFT INTO E SOUTHERN FREEWAY, LEFT INTO CLAIRWOOD/JACOBS OFF- REET, INTO HIME STREET, LEFT INTO LAWLEY STREET, RIGHT ER ROAD, INTO ARALIA CRESCENT, LEFT INTO IXORA ROAD, LEFT WIEST ROAD, RIGHT INTO WHITEHEAD ROAD, LEFT INTO CYCAS AD, RIGHT INTO RETREAT STREET, LEFT INTO OGLE ROAD, RIGHT INTO MARINE DRIVE, LEFT INTO TREASURE BEACH ROAD, LEFT EACH ROAD, LEFT INTO ST. GERAN GROVE, TO THE END POINT AT

		transport Department: Transport Province of KwaZulu-Natal		GAZETTE LGKZNG28-2021-NOV REGION: ALL
1)	Application Nu	nber: APP0134244	2)	Gazette Number: LGKZNG28-2021-NOV
3)	Applicant: BB N ID NO. 5603200 Association: Cl		4)	Applicant Address: 118 AZALEA GARDEN CATO MANOR MAYVILLE 4091
5)	Existing Licenc ID NO. NOT APP	e Holder: NOT APPLICABLE PLICABLE	6)	Existing Licence Holder Address: NOT APPLICABLE
7)	Type of applica	tion: NEW OPERATING LICENCE	8)	Operating Licence Number: NOTAVAILABLE
7) 9)	Vehicle Type: N		o) 10)	1 X 13 (SEATED) + 0 (STANDING)
11)	Region: DURBA		10)	
12.1	21004R21004R0	0047433 - CHESTERVILLE TO DURBAN		
	FROM CHESTE	RVILLE TOWNSHIP, CHESTERVILLE EXTENSION 1&2 TO D	URBAN (TC	MATOHALL TAXI RANK).
	INWARD ROUTE			,
	FROM CHESTEI 1, RETURN ALO ROAD, TURN LE SOLDIERS' WAY RIGHT INTO RU	RVILLE, CHESTERVILLE EXTENSION 2, TURN INTO INGWE NG DENI SHEPTONE ROAD, TURN RIGHT INTO BOOTH RC FT INTO UMBILO ROAD, TURN RIGHT INTO BEREA ROAD (, RIGHT INTO PINE STREET) OR LEFT INTO WEST STREE	DAD, LEFT (LEFT INTC ET, TURN L	, INTO DENIS SHEPSTONE ROAD, INTO CHESTERVILLE EXTENSION TO BELLAIR ROAD RIGHT INTO UMBILO RIGHT INTO FRANCOIS) WARWICK AVENUE, RIGHT INTO ALICE STREET, RIGHT INTO EFT INTO ALIWAL STREET, TURN LEFT INTO PINE STREET) TURN RKET ROAD RIGHT INTO SERVICE ROAD BEHIND THE ENGLISH
	RETURN.			
	FRANCOIS ROA RETURN ALONO	D, LEFT INTO BELLAIR ROAD RIGHT INTO BOOTH ROAD, "	TURN LEFT	ET, TURN RIGHT INTO SYDNEY ROAD, TURN RIGHT INTO "INTO DENIS SHEPSTONE INTO CHESTERVILLE EXTENSION AND O A ROAD LEADING TO CHESTERVILLE EXTENSION 2 AND
	NB: NO PASSEN	IGERS TO BE PICKED ALONG WEST STREET.		
12.2		0050220 - CONDITIONS / RESTRICTIONS 3 MAY BE PICKED UP AND / OR SET DOWN ONLY AT DESIG	GNATED TA	XI RANKS OR TAXI STOPS, WHICH SHALL EXCLUDE BUS STOPS.
	2.ON THE INBO		D UP END F	ROUTE FROM REACHING MALUKAZI, UNTIL REACHING THE
	3.0N THE RETU	RN TRIP TO UMBUMBULU, NO PASSENGERS MAY BE SET		ITIL PASSING MALUKAZI , SUBJECT TO CONDITION 5 BELOW.
	4.ENTRY OR RA MUST BE SUPP	NKING ON PRIVATE PROPERTY IS NOT PERMITTED WITH LIED TO THE BOARD.	IOUT THE V	WRITTEN PERMISSION OF THE LANDLORD, A COPY OF WHICH
), THE PICKING UP OR SETTING DOWN OF PASSENGERS		A COMMON ROUTE, AS CONTEMPLATED BY SECTION 88(2)(B) OF ROUTE IS NOT PERMITTED. A COPY OF SUCH AGREEMENT MUST
		HETHER ON-STREET OR OFF-STREET, ONLY THE TAXIS T SESS VEHICLES MUST HOLD ELSEWHERE AT DESIGNATE		BE ACCOMMODATED IN THE DEMARCATED AREA MAY OCCUPY SS AREAS
		'S OR LETTERS OF AUTHORITY MUST BE PRODUCED IN F ROVINCIAL DESTINATIONS	RESPECT C	IF ALL RANKS IN MUNICIPAL AREAS, MAJOR TOWNS AND CITIES
	GOOD FAITH AN CONFLICT DUE	ND THAT SUCH ROUTE WILL BE INVALID SHOULD IT TRAN	SPIRE THA	CONDITION THAT IT HAS BEEN APPROVED AND ALLOCATED IN T THE ROUTE OR PORTION THEREOF WILL OR HAS CAUSED COMMATION SUPPLIED TO THE BOARD OR AS A RESULT OF AN E BOARD FOR CORRECTION.
		MUST BE COVERED BY MOTOR VEHICLE INSURANCE AS	WELL AS F	PERSONAL LIABILITY INSURANCE
12.3	ROUTE 1B FROM CHERSTI ALONG DENNIS ROAD, TURN LE SOLDIER WAY, RIGHT INTO RU	SHEPSTONE ROAD, TURN RIGHT INTO BOOTH ROAD, LE EFT INTO UMBILO ROAD, TURN RIGHT INTO BEREA ROAD RIGHT INTO PINE STREET. OR (LEFT INTO WEST STREET	FT INTO BE (LEFT INTO , TURN LEF	IEPSTONE ROAD, INTO CHESTERVILLE EXTENSION1, RETURN ELLAIR ROAD RIGHT INTO UMBILO ROAD RIGHT INTO FRANCOIS O WARWICK AVENUE RIGHT INTO ALICE STREET, RIGHT INTO TI INTO ALIWAL STREET, TURN LETT INTO PINE STREET, JURN AD, RIGHT INTO SERVICE ROAD BEHIND THE ENGLISH MARKET TO
	FRANCOIS ROA RETURN ALONO CHESTERVILLE	D, LEFT INTO BELLAIR ROAD, RIGHT INTO BOOTH ROAD, 3 DENNIS SHEPSTONE, INTO NGWENYA ROAD, TURN LEF TOWNSHIP.	TURN LEF	ET, TURN RIGHT INTO SYDNEY ROAD, TURN RIGHT INTO T INTO DENNIS SHEPSTONE, INTO CHESTERVILLE EXTENSION AND ROAD LEADING TO CHESTERVILLE EXTENSION 2 AND PROCEED TO
	NB: NO PASSENGERS TO BE PICKED ALONG WEST STREET			

		transport	GAZETTE
2		Department:	LGKZNG28-2021-NOV
4		Transport	REGION: ALL
	State State	Province of KwaZulu-Natal	REGION. ALL
12.4	2206LS2206P90	0161070 - DURBAN TO DURBAN WESTVILLE UNIVERSI	ТҮ
	HIGHWAY, TUR ETHEMBENI RE UNIVERSITY RC	DAD TAXI RANK, TURN LEFT INTO WARWICK AVENUE, N LEFT INTO JAN SMUTS HIGHWAY OFF RAMP, TURN SIDENTIAL AREA, RETURN ALONG FORTY FIFTH ROA	TURN LEFT INTO CANONGATE ROAD, PROCEED INTO N3 WESTBOUND RIGHT INTO JAN SMUTS HIGHWAY TURN LEFT INTO FORTY FIFTH ROAD VIA D, TURN LEFT INTO JAN SMUTS HIGHWAY, TURN LEFT INTO LEFT INTO AND PROCEED TO THE UNIVERSITY OF DURBAN WESTVILLE CAMPUS. FROM
	INTO FORTY FII HIGHWAY,TURM SOLDIERS WAY VIA PINE STREE	SITY OF DURBAN WESTVILLE CAMPUS ALONG UNIVER FTH ROAD VIA ETHEMBENI RESIDENTIAL AREA,AND R V LEFT INTO N3 HIGHWAY ON RAMP, JOIN N3 EASTBO INTO GARDINER STREET, TURN LEFT INTO COMMER	RSITY ROAD, TURN LEFT AND ON RAMP INTO JAN SMUTS HIGHWAY, TURN RIGHT ETURN ALONGFORTY FIFTH ROAD, TURN RIGHT INTO JAN SMUTS UND HIGHWAY, OLD DUTCH ROAD, INTO ALICE STREET, TURN RIGHT INTO CIAL ROAD, TURN RIGHT INTO WALNUT ROAD, TURN RIGHT INTO PINE STREET RIGHT INTO RUSSELL STREET, TURN LEFT INTO LEOPOLD STREET, TURN RIGHT HALL TAXI RANK).
12.5		0047454 - CHESTERVILLE TO DURBAN	,
	ROPAD, TURN I INTO N3 TURN I SRVICE ROAD I WARWICK AVEI OFF-RAMP, TUR	RIGHT INTO WIGGINS ROAD, LEFT INTO BELLAIR ROA LEFT INTO BEREA ROAD NORTH, PROCEED TO OLD D BEHIND ENGLISH MARKET) INTO TOMATO HALL TAXI F VUE, TURN LEFT INTO CANONGATE ROAD, PROCEEN RU LEFT INTO BRICKFIELD, TURN RIGHT INTO JAN SM	LE TOWNSHIP ALONG MAHLATHI ROAD INTO NETLLETON ROAD, INTO WIGGINS D, INTO JAN SMUTS HIGHWAY, TURN LEFT INTO BRICKFIELD ROAD, TURN LEFT IUTCH ROAD, INTO ALICE STREET (RIGHT INTO MARKET ROAD OR RIGHT INTO A RANK AND RETURN AS FOLLOWS: FROM TOMATO HALL TAXI RANK INTO THE WESTERN FREEWAY (N3), WESTBOUND, TURN LEFT INTO BRICKFIELD ROAD UTS HIGHWAY, TURN LEFT INTO BELLAIR ROAD, TURN RIGHT INTO WIGGINS HESTERVILLE TOWNSHIP AND TO CHESERVILLE EXTENSION 3 TAXI RANK.
12.6	1. ON THE INW PASSENGERS I ALIWAL STREE ROUTE IS SUB. FORWARD JOU (EGGUMENI) UI 4. PASSENGER USED. 5. ENTR' MUST BE SUPP CONTEMPLATE PERMITTED. A TAXIS THAT CA DESIGNATED H AREAS, IN PAR PORTION OF A BE INVALID SHI BASED ON INON OF	MAY BE SET DOWN IN THE CBD (TAKE CBD BEING BEI T, RUSSEL STREET, LEOPOLD STREET, SYDNEY ROAI ECT TO AGREEMENT WITH AFFECTED TAXI ASSOCIA RNEY NO PASSENGERS MAY BE PICKED UP ALONG V TIL REACHING BELLAIR ROAD AND ON THE RETURN S MAY ONLY BE PICKED OR SET DOWN AT DESIGNAT Y OR RANKING ON PRIVATE PROPERTY IS NOT PERM LIED TO THE BOARD. 6. WITHOUT HAVING ENTERED I D BY SECTION 88(2) (B) OF ACT 22 OF 2000, THE PICK COPY OF SUCH AGREEMENT MUST BE SUPPLIED TO N BE ACCOMODATED IN THE DEMARCATED AREA MA OLDING AREAS. 8. RANK PERMITS OR LETTERS OF A ICULAR MAJORTOWNS AND CITIES AND IN PARTICUI ROUTE IS SUBJECT TO THE CONDITION THAT IT HAS DULD IT TRANSPIRE THAT THE ROUTE OR PORTION STRECT OR FALSE INFORMATION SUPPLIED TO THE	EENGERS MAY BE PICKED UP IN THE CBD AND ON THE RETURN JOURNEY NO REA STREET, ALICE STREET, SOLDIERS WAY, PINE STREET, WEST STREET, D, UMBILO ROAD, PRAUCOIS AND LIKE) 2, PICKING UP OF PASSENGERS EN TION AS CONTEMPLATED BY SECTION 88(2) (6) OF ACT 22 OF 2000.3. ON VIGGINS ROAD FROM THE CORNER OF WIGGINS AND NEW DUNBAR ROADS JOURNEY NO PASSENGERS MAY BE SET DOWN ON THE SAME STRECH OFROAD. TED TAXI STOPS OR TAXI RANK AND BUS RANK OR BUS STOPS MAY NOT BE ITTED WITHOUT WRITTEN PERMISSION OF THE LANDLORD, A COPY OF WHICH NTO AN AGREEMENT WITH OTHER OPERATORS ON A COMMON ROUTE, AS ING UP OR SETTING DOWN OF PASSENGERS ON SUCH ROUTE IS NOT THE BOARD. 7. AT RANKS, WHETHER ON STREET OR OFF STREET, ONLY THE Y OCCUPY THE RANK, EXCESS VEHICLES MUST HOLD ELSEWHERE AT UTHORITY MUST BE PRODUCED INRESPECT OF ALL RANKS IN MUNICIPAL LAR INTER-PROVIDIAL DESTINATIONS. 9. THE ALLOCATION OF ANY ROUTE OR BEEN APPROVED AND ALLOCATED IN GOOD FAITH AND THAT SUCH ROUTE WILL HERE OF WILL, OR HAS CAUSED CONFLICT DUE TO IT HAVING BEEN APPROVED BOARD OR AS ARESULT OF AN ERROR. IN SUCH INSTANCE THE OPERATING I. THE VEHICLE MUST BE COVERED BY MOTOR VEHICLE INSURANCE ASWELL AS
12.7	KZPRERC27186	79 - CHESTERVILLE TO PINETOWN.	
		RVILLE RANK RIGHT INTO SPINE ROAD LEFT INTO N3, FT TO MOODIE STREET, RIGHT TO HILL STREET TAXI	LEFT INTO M13, RIGHT EDEN ROAD, RIGHT STAPLETON ROAD, LEFT TO OLD RANK AND RETURN.
12.8		28 - CHESTERVILLE RANK TO WESTVILLE VARSITY CO	
	FROM CHESTE		E ROAD TO N3 TURN TO ST JAMES AVENUE, TURN LEFT TO LINK ROAD TO
	RETURN ROUT		
			DUTCH ROAD, RIGHT TO MARKET ROAD TO SERVICES ROAD TO CHESTERVILLE
12.9	RANK. KZPRERC27187	77 - DURBAN TO DURBAN WESTVILLE UNIVERSITY	
	INWARD JOURN		
	TURN LEFT TO RESIDENTIAL A	JAN SMUTS HIGHWAY OFF-RAMP, TURN RIGHT INTO	URN LEFT TO CANNONGATE ROAD PROCEED TO N3 WESTBOUND HIGHWAY, JAN SMUTS HIGHWAY, TURN LEFT TO FORT FIFTH ROAD VIA ETHEMBENI T INTO JAN SMUTS HIGHWAY, TURN LEFT INTO UNIVERSITY ROAD OFF-RAMP, RSITY OF DURBAN WESTVILLE CAMPUS.
	OUTARD JOURI	NEY:	
	RIGHT INTO FO HIGHWAY, TUR SOLDIERS WAY VIA PINE STREE	RTY FIFTH ROAD VIA ETHEMBENI RESIDENTIAL AREA N LEFT INTO N3 HIGHWAY ON RAMP, JOIN N3 EASTBC / INTO GARDINER STREET, TURN LEFT INTO COMMER	VERISTY ROAD, TURN LEFT AND ON RAMP INTO JAN SMUTS HIGHWAY, TURN AND RETURN ALONG FORTY FIFTH ROAD, TURN RIGHT INTO JAN SMUTS JUND HIGHWAY, OLD DUTCH ROAD, INTO ALICE STREET, TURN RIGHT INTO OLD RCIAL ROAD, TURN RIGHT INTO WALNUT ROAD, TURN RIGHT INTO PINE STREET RIGHT INTO RUSSEL STREET, TURN LEFT INTO LEOPOLD STREET, TURN RIGHT LL TAXI RANK).
12.10	KZPRERC27188	26 - PAVILION TO PINETOWN.	
		N RANK INTO SPINE ROAD TURN LEFT INTO N3, LEFT I MOODIE STREET, RIGHT TO HILL STREETND LEFT IN	M13 RIGHT TO EDEN ROAD, RIGHT TO STAPLETON ROAD, LEFT TO OLD MAIN TO HILL STREET TAXI RANK AND RETURN.
12.11	KZPRERC27188	75 - DURBAN TO WESTVILLE WESTWOOD CENTRE.	
	TURN LEFT TO	JAN SMUTS HIGHWAY OFF-RAMP, TURN RIGHT INTO	NTO WARWICK AVENUE, TURN LEFT INTO CANNONGATE ROAD, PROCEED TO N3, JAN SMUTS HIGHWAY PROCEED TO M13 AND TURN LEFT INTO ESSEX TERRACE, NLE ROAD AND PROCEED ITO NEW WESTWOOD SHOPPING CENTRE AND

	transport Department: Transport Province of KwaZulu-Natal		GAZETTE LGKZNG28-2021-NOV REGION: ALL		
1)	Application Number: APP0133865	2)	Gazette Number: LGKZNG28-2021-NOV		
3)	Applicant: FISOKUHLE KHESWA ID NO. 7702145466086 Association: MUSGRAVE TAXI ASSOCIATION (M&M)	4)	Applicant Address: 102 THE GABLES VICTORIA EMBANKMENT DURBAN 4001		
5)	Existing Licence Holder: NOT APPLICABLE ID NO. NOT APPLICABLE	6)	Existing Licence Holder Address: NOT APPLICABLE		
7)	Type of application: NEW OPERATING LICENCE	8)	Operating Licence Number: NOTAVAILABLE		
9)	Vehicle Type: MINIBUS	10)	1 X 15 (SEATED) + 0 (STANDING)		
11)	Region: DURBAN CENTRAL				
12.1		T INTO FIELD STF TATION, GAME CI ROAD, PICK UP A CITY PROCEED I EFT INTO MUSGF CENTRE AND AL	RET, PICK UP ALL COMMUTERS INTENDED TO BE CONVEYED TO TY AND ALL THE WAY TO MORNINGSIDE AND BEREA AREAS. THEN IND DROP OFF AT DURBAN RAILWAY STATION, PICK UP AND DROP NTO FIRST AVENUE, THEN MITCHELL CIRCLE, PROCEED INTO RAVE CENTRE, PROCEED AND TURN LEFT INTO (M13) BEREA ONG BEREA ROAD. PROCEED INTO WEST STREET ONLY		
12.2	220B8Q2206LT00179196 - INTER-CITY TO MUSGRAVE (BEREA & MORNINGSIDE): FROM APPROVED TAXI RANK IN PINE STREET TURN LEFT INTO GARDINER STREET TURN RIGHT INTO SMITH STREET PICK UP ALONG SMITH STREET ALL COMMUTERS INTENDED TO BE CONVEY TO BEREA ROAD AND BEREA CENTRE THEN PROCEED TO (M13) BEREA ROAD PICK UP AND DROP-OFF ALONG BEREA ROAD THEN TURN RIGHT INTO ESSENWOOD ROAD PICK UP AND DROP-OFF AT MUSGRAVE CENTRE, PICK- UP AND DROP-OFF ALONG BEREA ROAD THEN TURN RIGHT INTO SSENWOOD ROAD PICK UP AND DROP-OFF AT MUSGRAVE CENTRE, PICK- UP AND DROP-OFF AND PROCEED THEN TURN RIGHT INTO ST THOMAS ROAD PICK-UP AND DROP-OFF THEN TURN LEFT INTO MUSGRAVE ROAD AND PROCEED AND THEN PICK-UP AND DROP-OFF ALONG THE WAY TILL MITCHELL PARK THEN TURN RIGHT INTO FLORIDA ROAD PICK-UP AND DROP DROP-OFF AND PROCEED INTO WINDERMERE ROAD, MITCHELL CIRCLE AND PICK-UP AND DROP-OFF THEN LEFT INTO 151 AVE THEN LEFT INTO KENT ROAD, PICK- UP AND DROP-OFF AL GAME CITY THEN TURN RIGHT INTO (R102)UMGENI ROAD PICK-UP AND DROP-OFF AL COMULTERS INTENDED TO BE CONVEY INTO CITY CENTRE, TEACHERS CENTRE, KWAMASHU-RANK. NEWLANDS EAST TAXI RANK, WENTWORTH TAXI RANK AND THE WORKSHOP, PROCEED INTO SOLDIERS WAY THEN PROCEED INTO GRADINER STREET THEN TURN LEFT INTO WEST STREET DROP-OFF ONLY AND TURN LEFT INTO ALUVAL STREET THEN LEFT INTO PINE STREET WHERE THE STARTING POINT IS SITUATED. RANK 115.				
12.3	220B8Q2206LT00179197 - INTER - CITY TO MITCHELL PARK (MORNI	NG & BEREA):			
	FROM APPROVED TAXI RANK IN PINE STREET TURN LEFT INTO GARDINER STREET THEN TURN RIGHT INTO SMITH STREET THEN RIGHT INTO FIELD STREET, PICK-UP ALL COMMUTERS INTENDED TO BE CONVEY TO KWAMASHU RANK, TEACHERS CENTRE, DURBAN RAILWAY STATION, GAME CITY AND ALL THE WAY TO MORNINGSIDE AND BEREA AREAS THEN PROCEED INTO ALBERT STREET AND PROCEED INTO (R102) UMGENI ROAD PICK-UP AND DROP- OFF AT DURBAN RAILWAY STATION PICK-UP AND DROP-OFF THEN TURN LEFT INTO KENT ROAD PICK-UP AND DROP-OFF AT THE GAME CITY PROCEED INTO 1ST AVE THEN MITCHELL CIRCLE PROCEED INTO FLORIDA PICK- UP AND DROP-OFF AT THEN THEN THE GAME CITY PROCEED INTO 1ST AVE THEN MITCHELL CIRCLE PROCEED INTO FLORIDA PICK- UP AND DROP-OFF AT THEN TURN LEFT INTO MUSGRAVE ROAD PICK-UP AND DROP-OFF THEN TURN THEN AT MUSGRAVE CENTRE THEN PROCEED AND TURN LEFT INTO MUSGRAVE ROAD PICK-UP AND DROP-OFF THEN TURN RIGHT INTO BOTANIC GARDENS AND ALONG BEREA ROAD THEN PROCEED INTO VEST STREET AND DROPPING-OFF ONLY TILL TURN LEFT INTO ALIWAL STREET THEN LEFT INTO PINE STREET WHERE THE STARTING POINT IS SITUATED, RANK 115.				
12.4	220B8/02/20B8/0017917 - INTER - CITY TO MITCHELL PARK FROM APPROVED TAXI RANK IN PINE STREET TURN LEFT INTO GARDINER STREET THEN TURN RIGHT INTO SMITH STREET THEN RIGHT INTO FIELD STREET, PICK-UP ALL COMMUTERS INTENDED TO BE CONVEY TO KWAMASHU RANK, TEACHERS CENTRE, DURBAN RAILWAY STATION, GAME CITY AND ALL THE WAY TO MORNINGSIDE AND BEREA AREAS THEN PROCEED INTO ALBERT STREET AND PROCEED INTO INGENI ROAD PICK-UP AND DROP- OFF AT DURBAN RAILWAY STATION PICK-UP AND DROP-OFF THEN TURN LEFT INTO KENT ROAD PICK-UP AND DROP-OFF AT THE GAME CITY PROCEED INTO 1ST AVE THEN MITCHELL CIRCLE PROCEED INTO ALDRIA PICK-UP AND DROP-OFF EN ROUTE THEN TURN LEFT INTO MUSGRAVE ROAD PICK-UP AND DROP-OFF THEN TURN AND AT MUSGRAVE CENTRE THEN PROCEED AND TURN LEFT INTO MUSGRAVE ROAD PICK-UP AND DROP-OFF THEN TURN RIGHT INTO BOTANIC GARDENS AND ALONG BEREA ROAD THEN PROCEED INTO THEN THO (M13)BEREA ROAD NORTH PICK-UP AND DROP-OFF THEN TURN RIGHT INTO BOTANIC GARDENS AND ALONG BEREA ROAD THEN PROCEED INTO WEST STREET AND DROPPING-OFF ONLY TILL TURN LEFT INTO ALIWAL STREET THEN LEFT INTO PINE STREET WHERE THE STARTING POINT IS SITUATED, RANK 115.				
12.5	22088Q2208FY00191367 - INTER - CITY TO KENSINGTON HIEGHTS (MORNINGSIDE) FROM APPROVED TAXI RANK IN PINE STREET TURN LEFT INTO GARDINER STREET THEN TURN RIGHT INTO SMITH STREET THEN TURN RIGHT INTO FIELD STREET PICK-UP ALL COMMUTERS INTENDED TO BE CONVEY TO KWAMASHU TAXI RANK, TEACHERS CENTRE, STANDARD BANK, NATAL NEWSPAPERS. GAME CITY WINDERMERE CENTRE AND MORNINGSIDE AREA, THEN PROCEED INTO ALBERT STREET THEN PROCEED INTO 1ST AVE PICK-UP AND DROP-OFF PROCEED TO MITCHEL CIRCLE RIGHT INTO BURMAN DRIVE PROCEED INTO ST.MATHIAS ROAD PICK-UP AND DROP-OFF THEN TURN LEFT INTO (R102) UNGENI ROAD THEN TURN LEFT INTO SALISBURY ROAD THEN RIGHT INTO ST.MATHIAS ROAD AND BURMAN DRIVE LEFT GOODWILL DRIVE THEN TURN RIGHT INTO TREMATON. DRIVE PICK-UP AND DROP-OFF THEN TURN RIGHT INTO BURMAN DRIVE TO KENSINGTON HEIGHTS PICK-UP AND DROP-OFF THEN TURN LEFT INTO NORTH RIDGE ROAD THEN TURN LEFT INTO VALLEY VIEW ROAD AND TURN LEFT INTO TREMATON DRIVE PROCEED ALONG THE SAME ROUTE BACK TO CITY TILL EPSOM ROAD THEN PROCEED ACCORDING TO ROUTE(1) TO CITY CENTRE, PINE STREET TAXI RANK 115.				
12.6	AND FOLLOW ROUTE(3.) UP TO 1ST AVENUE THEN STAMFORD HIL INTO PERCY OSBORNE ROAD PICK-UP AND DROP-OFF THEN CROS THEN PROCEED AND TURN LEFT INTO WINDERMERE ROAD AND TI	CITY CENTRE, PINE STREET TAXI RANK 115. 2208802208FY00191384 - INTER - CITY TO KENSINGTON HEIGHT (VIA STAMFORDHILL ROAD) FROM APPROVED TAXI RANK IN PINE STREET PROCEED AND FOLLOW ROUTE(3.1) UP TO 1ST AVENUE THEN STAMFORD HILL ROAD AND THEN PICK-UP AND DROP-OFF ALONG THE WAY AND THEN PROCEED INTO PERCY OSBORNE ROAD PICK-UP AND DROP-OFF THEN CROSS GOBLE ROAD AND PICK-UP AND DROP-OFF AT LICENSING OFFICE BUREAU AND THEN PROCEED AND TURN LEFT INTO WINDERMERE ROAD AND TURN RIGHT INTO TREMATION DRIVE AND FOLLOW ROUTE(3.1) LIT HE WAY TO KENSINGTON HEIGHT AND OPERATE AS PER ROUTE(3(1) ALL THE WAY BACK TO CITY CENTRE TILL EPSOM ROAD THEN PROCEED ACCORDING TO			

		transport Department: Transport Province of KwaZulu-Nata	I	GAZETTE LGKZNG28-2021-NOV REGION: ALL
12.7	FROM APPROVE ALIWAL STREET BE CONVEYED 1 AND DROP-OFF AT DAVENPORT DROP-OFF THEI HOSPITAL TO PI CHELMSFORD, F	TO PICK-UP AND THEN TURN RIGHT I TO ENTABENI HOSPITAL, ST AUGUSTII THEN TURN RIGHT INTO (M11) MOORI CENTRE THEN PROCEED AND TURN) V TURN LEFT INTO CLARK ROAD PICK. CK-UP AND DROP-OFF EN ROUTE TILI	EFT INTO GARDINER STREET THEN TURN LEFT	ITE BUS STOPS ALL COMMUTERS INTENDED TO NTRE, THEN LEFT TO SYDNEY ROAD PICK-UP FT INTO BRAND ROAD PICK-UP AND DROP OFF IT INTO CHELMSFORD ROAD PICK-UP AND TH RIDGE ROAD TURN RIGHT INTO ENTABENI STIAN CENTRE RIGHT INTO CLARK ROAD, LEFT
	ROAD TO PICK-U HIGH THEN TUR ROAD PICK-UP A	II HOSPITAL PICK-UP AND TURN LEFT JP AT ST.AUGUSTINE HOSPITAL AND I IN LEFT INTO BRAND ROAD TO PICK-U	INTO SOUTH RIDGE ROAD TURN RIGHT INTO CL. IN ROUTE TURN LEFT MCDONALD ROAD PICK-U P AND DROP-OFF AT DAVENPORT CENTRE AND GHT BEREA ROAD PROCEED TO WEST STREET	IP AND DROP-OFF AND AT GLENWOOD BOYS EN-ROUTE TILL TURN RIGHT INTO MOORE
12.8	FROM APPROVE BUXTON CENTR TURN RIGHT INT OFF FROM ENTA OFF THEN TURN	E (GLENWOOD VILLAGE) THEN TURN TO CLARK ROAD THEN LEFT TURN INT ABENI HOSPITAL OPERATE AS PER RC	DORE AS PER ROUTE ² 4.1 THEN PROCEED ALONG LEFT INTO CHELMSFORD ROAD PICK-UP AND DF O SOUTH RIDGE ROAD THEN TURN RIGHT INTO UTE 4.1 ALL THE WAY TILL TURN LEFT INTO UMI CEED TO WEST STREET OFF-LOADING ONLY TIL	ROP-OFF AT ST AUGUSTINE HOSPITAL THEN ENTABENI HOSPITAL TO PICK-UP AND DROP-
12.9	220BG02206LS0	0191418 - FROM ENTABENI HOSPITAL.		
	ROAD PICK-UP A INTO SOLDIERS THEN PROCEED	AND DROP-OFF EN-ROUTE THEN PRO WAY, OFF-LOADING ONLY AT KWAMA	GHT INTO (M13) BEREA ROAD NORTH PICK-UP A CEED INTO R102) ALICE STREET PICK-UP AND DI SHU TAXI RANK,NEWLANDS EAST TAXI RANK, W IN WEST STREET TO OFF-LOAD ONLY AT DURB/ TO PINE STREET TAXI RANK 115.	ROP-OFF THEN PROCEED AND TURN RIGHT /ENTWORTH TAXI RANK AND THE WORKSHOP,
12.10	220BG1220BFZ0	0191415 - 4.3.MARKET TO TOLGATE (\	/IA MOORE ROAD).	
			EED ALONG MARKET ROAD THEN TURN RIGHT I) ENTABENI HOSPITAL & ST AUGUSTINE HOSPIT	
12.11	220BG1220BFZ0	0191416 - 4.3.FROM MARKET TO TOLL	GATE (VIA BEREA ROAD).	
	ÌNTO (M13) BERI	VICE ONLY FROM 04:30 AM TO 07:45AN EA ROAD AND OPERATE AS PER ROU HE FOLLOWING ROUTE (4.3 BELOW).	I) PROCEED ALONG MARKET ROAD THEN TURN TE 4.2 ALL THE WAY TO AUGUSTINE AND ENTABL	RIGHT INTO SMITH STREET AND PROCEED ENI HOSPITAL FROM ENTABENI HOSPITAL

		transport		GAZETTE
9		Department:		LGKZNG28-2021-NOV
4	SUITE SUITE	Transport Province of KwaZulu-Natal		REGION: ALL
1)	Application Nun	nber: APP0133868	2)	Gazette Number: LGKZNG28-2021-NOV
-,	ID NO. 77021454	KUHLE KHESWA 166086 ISGRAVE TAXI ASSOCIATION (M&M)	4)	Applicant Address: 102 THE GABLES VICTORIA EMBANKMENT DURBAN
	Existing Licence ID NO. NOT APP	Holder: NOT APPLICABLE	6)	4001 Existing Licence Holder Address: NOT APPLICABLE
7)	Type of applicat	ion: NEW OPERATING LICENCE	8)	Operating Licence Number: NOTAVAILABLE
9)	Vehicle Type: M		10)	1 X 15 (SEATED) + 0 (STANDING)
11)	Region: DURBA			
12.1	PICK UP AND DF KWAMASHU TAX PROCEED INTO OFF, THEN TURI FLORIDA ROAD. ROAD NORTH P	NOP OFF ALONG SMITH STREET, THEN TURN RIGHT (I RANK, TEACHERS CENTRE, DURBAN RAILWAY STA ALBERT STREET PROCEED INTO (R102) UMNGENI R N LEFT INTO KENT ROAD, PICK UP DROP AT GAME C PICK UP AND DROP OFF EN-ROUTE, THEN TURN LEI	INTO FIELD STR ATION, GAME CI OAD, PICK UP A ITY PROCEED II FT INTO MUSGR ENTRE AND AL	TURN LEFT INTO GARDNER STREET, TURN INTO SMITH STREET, IEET, PICK UP ALL COMMUTERS INTENDED TO BE CONVEYED TO TY AND ALL THE WAY TO MORNINGSIDE AND BEREA AREAS. THEN ND DROP OFF AT DURBAN RAILWAY STATION, PICK UP AND DROP YTO FIRST AVENUE, THEN MITCHELL CIRCLE, PROCEED INTO INTO FIRST AVENUE, THEN MITCHELL CIRCLE, PROCEED INTO AVE CENTRE, PROCEED AND TURN LEFT INTO (M13) BEREA ONG BEREA ROAD. PROCEED INTO WEST STREET ONLY AXI RANK 115.
12.2	FROM TAXI RAN SYDNEY ROAD, UP AND DROP C ROAD, PICK UP OR RANKING ON SUPPLIED TO B PRIVATE PROPE BOARD), TURN I UMBILO ROAD, I UMBILO ROAD, I UMBILO ROAD, I TURN LEFT INIT LOADING ONLY, "ALTERNATIVEF PICK UP AND DF AUGUSTINE HO: DROP OFF FROU INTO BEREA RO RANK 115.	PICK UP AND DROP OFF, THEN RIGHT INTO (M11) M IFF AT DAVENPORT CENTRE, THEN PROCEED AND T AND DROP OFF, THEN TURN LEFT INTO CLARK ROAL I PRIVATE PROPERTY IS NOT PERMITTED WITHOUT DARD), TURN RIGTH INTO ENTABENI HOSPITAL TO F CRTY IS NOT PERMITTED WITHOUT THE WRITTEN PE LEFT INTO SOUTH RIDGE ROAD, RIGHT INTO CLARK RIGHT INTO BEREA ROAD, PROCEED TO AND ALONG IET INTO TAXI RANK 115.4.1.1. ALTERNATIVE RETU IVAN RIGHT INTO CLARK ROAD, TURN RIGHT INTO CLARK RIGHT INTO CLARK ROAD, PICK UP AND DROP OFF, TURN TO MOORE ROAD, PICK UP AND DROP OFF, LEFT INTO TURN LEFT INTO ALIVAL STREET, LEFT INTO PINE S ROM APPROVED TAXI RANK 115 IN PINE STREET PR ROM APPROVED TAXI RANK 115 IN PINE STREET PR ROM APPROVED TAXI RANK 115 IN PINE STREET PR SPITAL, THEN TURN RIGHT INTO CLARK ROAD, LEFT M ENTABENI HOSPITAL AND PROCEED AS PER ROUT AD, PROCEED TO WEST STREET, OFF-LOADING ONL	STREET, THEN 1 CORE ROAD, PIG URN RIGHT INT D, PICK UP AND INT PICK UP AND DR RMISSION OF T ROAD, LEFT INT WEST STREET RN ROUTEFROM ELEMSFORD RO LEFT INTO BRAM STREET TO TAXI OCEED TILL MO O UMBILO ROAI STREET TO TAXI OCEED TILL MO D THEN TURN LE INTO SOUTH RI TE 4.1. ALL THE T Y, LEFT INTO A	TURN RIGHT INTO SMITH STREET TO PICK UP, THEN LEFT TO CK UP AND DROP OFF, THEN TURN LEFT INTO BRAND ROAD, PICK O MCDONALD ROAD, THEN TURN RIGHT INTO CHELMSFORD DROP OFF, THEN TURN LEFT INTO SOUTH RIDGE ROAD (ENTRY "ERMISSION OF THE LANDLORD, A COPY OF WHICH MUST BE OP OFF FROM ENTABENI HOSPITAL (ENTRY OR RANKING ON HE LANDLORD, A COPY OF WHICH MUST BE SUPPLIED TO THE TO CHELMSFORD ROAD, RIGHT INTO MOORE ROAD, LEFT INTO , OFF-LOADING ONLY, TURN LEFT INTO ALIWAL STREET, LEFT A ENTABENI HOSPITAL PICK UP AND TURN LEFT INTO SOUTH AD, TO PICK UP AT ST AUGUSTINE HOSPITAL AND EN-ROUTE ND ROAD TO PICK UP AND DROP OFF AT DAVENPORT CENTRE,), RIGHT INTO BEREA ROAD, PROCEED TO WEST STREET, OFF- IRANK 115,"4.2CITY TO TOLLGATE (GLENWODS & BEREA): ORE AS PER ROUTE 4.1 THEN PROCEED ALONG MOORE ROAD, PICT HIDO FUCK UP AND ENTREET INTO PICK UP AND WAY TO UMBILO ROAD, PICK UP AND DROP OFF AT ST DGE ROAD, RIGHT INTO ENTABENI HOSPITAL TO PICK UP AND WAY TO UMBILO ROAD, PICK UP AND DROP OFF, TURN RIGHT LIWAL STREET, TURN LEFT INTO PINE STREET AND PROCEED TO
12.3	FROM APPROVE ALL COMMUTER ALONG BEREA F PROCEED THEN PICK-UP AND DF PROCEED INTO UP AND DROP-C CONVEY INTO C PROCEED INTO	IS INTENDED TO BE CONVEY TO BEREA ROAD AND E ROAD THEN TURN RIGHT INTO ESSENWOOD ROAD P TURN RIGHT INTO ST THOMAS ROAD PICK-UP AND ROP-OFF ALONG THE WAY TILL MITCHELL PARK THE WINDERMERE ROAD, MITCHELL CIRCLE AND PICK-U PFF AT GAME CITY THEN TURN RIGHT INTO (R102)UM ITY CENTRE, TEACHERS CENTRE, KWAMASHU-RANN	DINER STREET BEREA CENTRE PICK UP AND DR DROP-OFF THE N TURN RIGHT IP AND DROP-O IGENI ROAD PIC K. NEWLANDS E REET THEN TU	TURN RIGHT INTO SMITH STREET PICK UP ALONG SMITH STREET THEN PROCEED TO (M13) BEREA ROAD PICK UP AND DROP-OFF OP-OFF AT MUSGRAVE CENTRE, PICK- UP AND DROP OFF AND N TURN LEFT INTO MUSGRAVE ROAD AND PROCEED AND THEN INTO FLORIDA ROAD PICK-UP AND DROP DROP-OFF AND FF THEN LEFT INTO IST AVE THEN LEFT INTO KENT ROAD, PICK- XX-UP AND DROP-OFF ALL COMMUTERS INTENDED TO BE AST TAXI RANK, WENTWORTH TAXI RANK AND THE WORKSHOP, RN LEFT INTO WEST STREET DROP-OFF ONLY AND TURN LEFT IS SITUATED, RANK 115.
12.4	FROM APPROVE STREET, PICK-U AND ALL THE W AND DROP- OFF LEFT INTO KENT UP AND DROP-C THEN PROCEED BEREA ROAD TH WHERE THE ST	P ALL COMMUTERS INTENDED TO BE CONVEY TO K AY TO MORNINGSIDE AND BEREA AREAS THEN PRO AT DURBAN RAILWAY STATION PICK-UP AND DROP. ROAD PICK-UP AND DROP-OFF AT THE GAME CITY OFF EN ROUTE THEN TURN LEFT INTO MUSGRAVE R AND TURN LEFT INTO (M13)BEREA ROAD NORTH PI IEN PROCEED INTO WEST STREET AND DROPPING- ARTING POINT IS SITUATED, RANK 115.	DINER STREET WAMASHU RAN CEED INTO ALB -OFF THEN TUR PROCEED INTO OAD PICK-UP AN CK-UP AND DRO	THEN TURN RIGHT INTO SMITH STREET THEN RIGHT INTO FIELD K, TEACHERS CENTRE, DURBAN RAILWAY STATION, GAME CITY ERT STREET AND PROCEED INTO (R102) UMGENI ROAD PICK-UP N 1ST AVE THEN MITCHELL CIRCLE PROCEED INTO FLORIDA PICK- ND DROP-OFF ALONG THE ROUTE AND AT MUSGRAVE CENTRE 0P-OFF THEN TURN RIGHT INTO BOTANIC GARDENS AND ALONG TURN LEFT INTO ALIWAL STREET THEN LEFT INTO PINE STREET
12.5	FROM APPROVE STREET, PICK-U AND ALL THE W AND DROP- OFF CITY PROCEED MUSGRAVE RO/ ROAD NORTH P	P ALL COMMUTERS INTENDED TO BE CONVEY TO K' AY TO MORNINGSIDE AND BEREA AREAS THEN PRO AT DURBAN RAILWAY STATION PICK-UP AND DROP. INTO 1ST AVE THEN MITCHELL CIRCLE PROCEED IN AD PICK-UP AND DROP-OFF ALONG THE ROUTE AND ICK-UP AND DROP-OFF THEN TURN RIGHT INTO BOT	WAMASHU RAN CEED INTO ALB OFF THEN TUR TO FLORIDA PIO AT MUSGRAVE ANIC GARDENS	THEN TURN RIGHT INTO SMITH STREET THEN RIGHT INTO FIELD K, TEACHERS CENTRE, DURBAN RAILWAY STATION, GAME CITY ERT STREET AND PROCEED INTO (R102) UMGENI ROAD PICK-UP N LEFT INTO KENT ROAD PICK-UP AND DROP-OFF AT THE GAME X-UP AND DROP-OFF EN ROUTE THEN TURN LEFT INTO CENTRE THEN PROCEED AND TURN LEFT INTO (M13)BEREA AND ALONG BEREA ROAD THEN PROCEED INTO WEST STREET PINE STREET WHERE THE STARTING POINT IS SITUATED, RANK
12.6	FROM APPROVE FIELD STREET F NEWSPAPERS. I PICK-UP AND DF THEN TURN LEF LEFT GOODWILL KENSINGTON HI LEFT INTO TREM	VICK-UP ALL COMMUTERS INTENDED TO BE CONVEY GAME CITY WINDERMERE CENTRE AND MORNINGSII SOP-OFF PROCEED TO MITCHEL CIRCLE RIGHT INTO T INTO (R102) UMGENI ROAD THEN TURN LEFT INTO DRIVE THEN TURN RIGHT INTO TREMATON. DRIVE EIGHTS PICK-UP AND DROP-OFF THEN TURN LEFT IN	DINER STREET TO KWAMASHU DE AREA, THEN BURMAN DRIVI SALISBURY RO PICK-UP AND DI ITO NORTH RID	THEN TURN RIGHT INTO SMITH STREET THEN TURN RIGHT INTO J TAXI RANK, TEACHERS CENTRE, STANDARD BANK, NATAL PROCEED INTO ALBERT STREET THEN PROCEED INTO 1ST AVE E PROCEED INTO ST.MATHIAS ROAD PICK-UP AND DROP-OFF JAD THEN RIGHT INTO ST.MATHIAS ROAD AND BURMAN DRIVE ROP-OFF THEN TURN RIGHT INTO BURMAN DRIVE TO GE ROAD THEN TURN LEFT INTO VALLEY VIEW ROAD AND TURN LL EPSOM ROAD THEN PROCEED ACCORDING TO ROUTE(1) TO

		transport	GAZETTE
4		Department:	LGKZNG28-2021-NOV
		Transport	REGION: ALL
	Minister SAM	Province of KwaZulu-Natal	REGION: ALL
12.7	AND FOLLOW R INTO PERCY OS THEN PROCEED KENSINGTON H	DUTE(3.1) UP TO 1ST AVENUE THEN STAMFORE BORNE ROAD PICK-UP AND DROP-OFF THEN C AND TURN LEFT INTO WINDERMERE ROAD AN	IT (VIA STAMFORDHILL ROAD) FROM APPROVED TAXI RANK IN PINE STREET PROCEED HILL ROAD AND THEN PICK-UP AND DROP-OFF ALONG THE WAY AND THEN PROCEED ROSS GOBLE ROAD AND PICK-UP AND DROP-OFF AT LICENSING OFFICE BUREAU AND ID TURN RIGHT INTO TREMATON DRIVE AND FOLLOW ROUTE(3.(I) ALL THE WAY TO HE WAY BACK TO CITY CENTRE TILL EPSOM ROAD THEN PROCEED ACCORDING TO
12.8	FROM APPROVU ALIWAL STREET BE CONVEYED AND DROP-OFF THOUSPORT DROP-OFF THEI HOSPITAL TO PI CHELMSFORD, I ALIWAL STREET ALTERNATIVE R FROM ENTABEN ROAD PICK-UP / HIGH THEN TUR ROAD PICK-UP /	TO PICK-UP AND THEN TURN RIGHT INTO SMI' TO ENTABENI HOSPITAL, ST AUGUSTINE HOSPI THEN TURN RIGHT INTO (M11) MOORE ROAD F CENTRE THEN PROCEED AND TURN RIGHT IN 1 TURN LEFT INTO CLARK ROAD PICK-UP AND I CK-UP AND DROP-OFF EN ROUTE TILL WARWIR RIGHT MOORE ROAD, LEFT UMBILO ROAD, RIG , LEFT PINE STREET TAXI RANK 115. OUTE I HOSPITAL PICK-UP AND TURN LEFT INTO SOU JP AT ST.AUGUSTINE HOSPITAL AND EN ROUT N LEFT INTO BRAND ROAD TO PICK-UP AND DI	DD & BEREA) CARDINER STREET THEN TURN LEFT INTO WEST STREET THEN TURN RIGHT INTO TH STREET TO PICK-UP AT ALL TOLLGATE BUS STOPS ALL COMMUTERS INTENDED TO TAL, GLENWOOD AND DAVENPORT CENTRE, THEN LEFT TO SYDNEY ROAD PICK-UP ICK-UP AND DROP-OFF THEN TURN LEFT INTO BRAND ROAD PICK-UP AND DROP OFF TO MCDONALD ROAD THEN TURN RIGHT INTO CHELMSFORD ROAD PICK-UP AND DROP-OFF THEN TURN LEFT INTO SOUTH RIGGE ROAD TURN RIGHT INTO ENTABENI X AVENUE AND BEREA ROAD AT CHRISTIAN CENTRE RIGHT INTO CLARK ROAD, LEFT HT BEREA ROAD, PROCEED WEST STREET OFF-LOADING ONLY TILL TURN LEFT UTH RIDGE ROAD TURN RIGHT INTO CLARK ROAD TURN RIGHT INTO CHELMSFORD E TURN LEFT MCDONALD ROAD PICK-UP AND DROP-OFF AND AT GLENWOOD BOYS ROP-OFF AT DAVENPORT CENTRE AND EN-ROUTE TILL TURN RIGHT INTO MOORE IEA ROAD PROCEED TO WEST STREET OFF-LOADING ONLY TILL TURN LEFT ALIWAL
12.9	220B8Q220BFZ0 FROM APPROVE BUXTON CENTR TURN RIGHT INT OFF FROM ENT/ OFF THEN TURN	0191414 - INTER - CITY TO TOLGATE (GLENWO ED TAXI RANK IN PINE STREET TILL MOORE AS E (GLENWOOD VILLAGE) THEN TURN LEFT INT O CLARK ROAD THEN LEFT TURN INTO SOUTH BENI HOSPITAL OPERATE AS PER ROUTE 4.1	PER ROUTE ² 4.1 THEN PROCEED ALONG MOORE ROAD PICK-UP AND DROP-OFF AT O CHELMSFORD ROAD PICK-UP AND DROP-OFF AT ST AUGUSTINE HOSPITAL THEN I RIDGE ROAD THEN TURN RIGHT INTO ENTABENI HOSPITAL TO PICK-UP AND DROP- ALL THE WAY TILL TURN LEFT INTO UMBILO ROAD PICK-UP AND DROP-UP AND DROP- WEST STREET OFF-LOADING ONLY TILL TURN LEFT INTO ALIWAL STREET THEN TURN
12.10	220BG02206LS0	0191418 - FROM ENTABENI HOSPITAL.	
	ROAD PICK-UP / INTO SOLDIERS THEN PROCEED	AND DROP-OFF EN-ROUTE THEN PROCEED INT WAY, OFF-LOADING ONLY AT KWAMASHU TAX	0 (M13) BEREA ROAD NORTH PICK-UP AND DROP-OFF THEN PROCEED TO OLD DUTCH O R102) ALICE STREET PICK-UP AND DROP-OFF THEN PROCEED AND TURN RIGHT I RANK,NEWLANDS EAST TAXI RANK, WENTWORTH TAXI RANK AND THE WORKSHOP, STREET TO OFFL-DAD ONLY AT DURBAN MAIN POST OFFICE THEN PROCEED AND STREET TAXI RANK 115.
12.11	220BG1220BFZ0	0191415 - 4.3.MARKET TO TOLGATE (VIA MOOF	E ROAD).
		D TAXI RANK IN MARKET ROAD PROCEED ALC AS PER ROUTE(*4.2) ALL THE WAY TO ENTABL	NG MARKET ROAD THEN TURN RIGHT INTO SMITH STREET AND LEFT TO SYDNEY ENI HOSPITAL & ST AUGUSTINE HOSPITAL.
12.12	220BG1220BFZ0	0191416 - 4.3.FROM MARKET TO TOLLGATE (VI	A BEREA ROAD).
	ÎNTO (M13) BER		ED ALONG MARKET ROAD THEN TURN RIGHT INTO SMITH STREET AND PROCEED THE WAY TO AUGUSTINE AND ENTABENI HOSPITAL FROM ENTABENI HOSPITAL

		transport Department:		GAZETTE
2		Transport		LGKZNG28-2021-NOV
4	ALL SUIT	Province of KwaZulu-Natal		REGION: ALL
1)	Application Nur	nber: APP0134250	2)	Gazette Number: LGKZNG28-2021-NOV
3)	Applicant: S MA ID NO. 7208265	432080	4)	Applicant Address: E1103 NTUZUMA
5)		HOOLAS TAXI ASSOCIATION e Holder: ZN MANZI 504082	6)	4359 Existing Licence Holder Address: 36 TIMAVO DRIVE LA LUCIA
				DURBAN KWA-ZULU NATAL 4051
7)	Type of applica	tion: NORMAL TRANSFER	8)	Operating Licence Number: LGKZN1403001791
9)	Vehicle Type: N	IINIBUS	10)	1 X 15 (SEATED) + 0 (STANDING)
11)	Region: GREAT	ER NORTH		
12.1	2206LS2206SA0	0055922 - BHOOLAS TAXI RANK TO PHOENIX PLAZA.		
	INTO RYDALVAI INTO PHOENIX PHOENIX HIGH	LE DRIVE THEN LEFT INTO PARTHENON STREET PICK TAXI RANK OR ALTERNATIVELY, PROCEED ALONG RY	(AND DROP. TL ('DAVALE DRIVE) PANDORA STI	INTO PHOENIX HIGHWAY PROCEED ALONG AND TURN RIGHT JRN RIGHT INTO PANDORA STREET THEN TURN LEFT AND DRIVE E AND TURN LEFT INTO LONGCROFT DRIVE AND LEFT INTO EEET DROP OF PASSENGERS THEN TURN LEFT INTO THE RANK DOING THE SAMETHING.
	REVERSE ROUT	TE.		
	FROM PHOENIX	TAXI RANK DRIVE BACKWARDS USING THE SAME FO	ORWARD ROUT	Ε.
	DRIVE ALONG I ROUTE 3 ABOV		DRIVE AND LEF	T AGAIN INTO GILHAM AVENUE AND DRIVE ALONG AS STATED IN AM DRIVE AND RIGHT INTO NORTHEN DRIVE. THEN LEFT INTO
12.2	2206LS2206TW0	00055924 - 3. BHOOLAS TAXI RANK TO WHITE HOUSE,	, PHOENIX.	
		S TAXI RANK TURN LEFT INTO PHOENIX INDUSTRIAL I ALLY TURN RIGHT INTO PHOENIX HIGHWAY. RIGHT IN		N RIGHT INTO ABERDARE DRIVE TURN LEFT ALONG ABERDARE DGE DRIVE AND THEN LEFT INTO R102.
	ALTERNATIVEL	Υ,		
	MARSHALL DRI MILL WAY. PRO	VE, RIGHT INTO BURNSIDE ROAD AND THEN RIGHT II CEED TO JOIN GOLF COURSE DRIVE RIGHT INTO FLA	NTO FIELD ROA NDERS DRIVE,	HT THEN FINALLY TURN LEFT INTO R102.TURN LEFT INTO D, RIGHT INTO SIPHOSETHU DRIVE AND THEN LEFT INTO SUGAR TURN AROUND AT MONTGOMERY DRIVE THEN TURN LEFT INTO D ROAD THEN TURN LEFT INTO R102 DRIVE ALONG AND PARK AT
	ALTERNATIVE F	ROUTE:		
		O WHITEHOUSE.	OAD AND LEFT I	NTO M25 PROCEED STRAIGHT AND TURN LEFT INTO R102 THEN
	FROM WHITEHO			RAIGHT BACK TO THE STARTING POINT USING THE SAME OVE IN 4.
	FROM BHOOLA	ALLY TURN RIGHT INTO PHOENIX HIGHWAY, RIGHT IN		N RIGHT INTO ABERDARE DRIVE TURN LEFT ALONG ABERDARE DGE DRIVE AND THEN LEFT INTO R102 AND PROCEED TO WHITE
	ALTERNATIVE F	ROUTE:		
		O WHITEHOUSE.	OAD AND LEFT I	NTO M25 PROCEED STRAIGHT AND TURN LEFT INTO R102 THEN
	FROM WHITEHO		AND DRIVE STI OUTE AS STAT	RAIGHT BACK TO THE STARTING POINT USING THE SAME ED IN 2 ABOVE.
12.3	2206LS2206U20	0055925 - 4.BHOOLAS STORE TO VERULAM VIA PHOE	NIX RESIDENTI	AL AREA.
	STRAIGHT AND		R102 AND TURN	ONG THEN TURN LEFT INTO PHOENIX HIGHWAY AND PROCEED N LEFT INTO IT , TURN RIGHT INTO WICK STREET AND LEFT INTO
	ALTERNATIVEL DRIVE, THEN T			AND LEFT INTO FERNHAM DRIVE AND LEFT AGAIN INTO LEBNHAM RDS VERULAM , INTO WICKS STREET AND LEFT INTO IRELAND



transport Department: Transport Province of KwaZulu-Natal GAZETTE

LGKZNG28-2021-NOV

REGION: ALL

12.4 2206LS2202H100055923 - BHOOLAS TAXI RANK TO TONGAAT VIA VERULAM.

2.1. FROM BHOOLAS TAXI RANK TURN LEFT INTO INDUSTRIAL PARK ROAD, PROCEED ALONG THEN DROP PASSENGERS TURN LEFT INTO PHOENIX HIGHWAY AND DRIVE STRAIGHT ALONG THIS ROAD UNTIL TURNING LEFT INTO NORTHEN DRIVE DROP OF PASSENGERS.

OR TURN LEFT INTO FERNHAM DRIVE PICK N' DROP AND LEFT AGAIN INTO LENHAM DRIVE. THEN TURN LEFT INTO NORTHEN DRIVE (PICK & DROP) AND LEFT AGAIN INTO R102 TOWARDS VERULAM DROP OFF ONLY. TURN RIGHT INTO WICK STREET AND LEFT INTO IRELAND STREET AND TURN LEFT INTO VERULAM TAXI RANK. FROM VERULAM (DROP OFF) TURN LEFT INTO IRELAND STREET AND LEFT INTO MORS STREET. PROCEED RIGHT INTO SHALIMAR ROAD THEN RIGHT INTO VINCENT DICKENS ROAD THEN LEFT INTO RIGZ TOWARDS TONGAAT BECOMING MAIN ROAD. TURN LEFT INTO MARKET LANE THEN DRIVE STRAIGHT INTO TONGAAT TAXI RANK LOAD AND BACK TO BHOOLAS DOING THE SAME ROUTE.

2. ALTERNATIVE ROUTE TO TONGAAT VIA VERULAM.

2.2. FROM BHOOLAS TAXI RANK TURN RIGHT INTO INDUSTRIAL PARK ROAD THEN LEFT TURN INTO AN ON RAMP TO M25.TURN LEFT INTO N2 FREEWAY AND THEN LEFT INTO M41/ R102 TOWARDS VERULAM RIGHT NORTHEN DRIVE DROP OFF ONLY, LEFT OLD MAIN ROAD AND LEFT UMDLOTI LINK/ M27 THEN PROCEED ALONG USING THE FORWARD ROUTE AS STATED ABOVE, OR

PROCEED ALONG INDUSTRIAL PARK DRIVE THEN TURN LEFT INTO M25 AND LEFT INTO R102 PASS THROUGH TO WHITEHOUSE IN PHOENIX AND THEN PROCEED ALONG R102 TOWARDS VERULAM TAXI RANK DROP OFF AND PROCEED TO TONGAAT LEFT INTO IRELAND STREET, INTO MOSS STREET. FROM VERULAM (DROP OFF) TURN LEFT INTO IRELAND STREET AND LEFT INTO MOSS STREET. PROCEED RIGHT INTO SHALIMAR ROAD THEN RIGHT

FROM VERULAM (DROP OFF) TURN LEFT INTO IRELAND STREET AND LEFT INTO MOSS STREET. PROCEED RIGHT INTO SHALIMAR ROAD THEN RIGHT INTO VINCENT DICKENS ROAD THEN LEFT INTO R102 TOWARDS TONGAAT BECOMING MAIN ROAD. TURN LEFT INTO MARKET LANE THEN DRIVE STRAIGHT INTO TONGAAT TAXI RANK LOAD AND BACK TO BHOOLAS DOING THE SAME ROUTE.

FROM TONGAAT TAXI RANK TURN RIGHT INTO MARKET LANE THEN RIGHT INTO MAIN ROAD BECOMING R102 THEN DRIVE BACKWARDS USING THE SAME FORWARD ROUTE.

2.3 ALTERNATIVE REVERSE ROUTE.

FROM TONGAAT TAXI RANK TURN RIGHT INTO MARKET LANE THE LEFT INTO MAIN ROAD AND THEN RIGHT INTO WATSON HIGHWAY. TURN RIGHT INTO N2 FREEWAY ON RAMP. PROCEED ALONG N2 FREEWAY AND THEN TURN RIGHT AND JOIN M25 TOWARDS KWAMASHU THEN PROCEED ALONG UNTIL TURNING RIGHT INTO INDUSTRIAL PARK ROAD ON THE LEFT.

		transport Department: Transport Province of KwaZulu-Natal		GAZETTE LGKZNG28-2021-NOV REGION: ALL		
1)	Application Nur	nber: APP0134198	2)	Gazette Number: LGKZNG28-2021-NOV		
3)	Applicant: T KH ID NO. 86081054 Association: NT		4)	Applicant Address: B571 HLABELELA ROAD KWAMASHU 4359		
5)	Existing Licenc ID NO. 49101653	e Holder: SL KHUMALO 328085	6)	Existing Licence Holder Address: A 540 BOBO ROAD NTUZUMA DURBAN KWA-ZULU NATAL 4359		
7)	Type of application	tion: NORMAL TRANSFER	8)	Operating Licence Number: LGKZN1403000417		
9)	Vehicle Type: M		10)	1 X 12 (SEATED) + 0 (STANDING)		
11)	Region: GREAT					
12.1		10050293 - DURBAN TO NTUZUMA A & B: RETURN ROUTE				
		(251 B INTO AND ALONG FIELD STREET, INTO ALBERT S ROAD, INTO INANDA ROAD (M21).	TREET INTO	D UMGENI ROAD (R102), INTO NORTH COAST ROAD, LEFT INTO		
	INANDA ROAD (EXPRESSWAY (INTO INGCEBO	M21) ALONG M21 INTO INANDA HIGHWAY, LEFT INTO NEV NTUZUMA MAIN), RIGHT INTO MPISI ROAD, LEFT INTO BH	WLÀNDŚ W IEJANE RO	JRN RIGHT INTO OFF-RAMP FROM THE N2 TO M21, LEFT INTO EST DRIVE, RIGHT INTO CASTLEHILL DRIVE, LEFT INTO NEWLANDS AD, LEFT INTO MPANGELE ROAD, RIGHT INTO NKASA ROAD, LEFT DRIVE TO THE BUS DEPOT AND RETURN ALONG INGCEBO DRIVE		
		(251 IN WARWICK AVENUE, RIGHT INTO ALICE STREET, I CTION IMPOSED DURING PROVISIONAL REGISTRATION \$		ALBERT STREET AND PROCEED AS PER 2.2 OR 2.1 TO NTUZUMA. Y.		
12.2	2206MY21004R0	0050292 - NTUZUMA A&B TO DURBAN				
	ROAD, LEFT INT			UMA BUS DEPORT AND RETURN, TURNING LEFT INTO MQHAWE WE ROAD, RIGHT INTO MNCAKA ROAD, LEFT INTO MPANGELE		
	1.2. FROM NTINI TAXI STOP ON INGCEBO DRIVE, ALONG INGCEBO DRIVE TO NTUZUMA BUS DEPOT AND RETURN, TURNING LEFT INTO MOHAWE ROAD, LEFT INTO EGUGWINI STREET, RIGHT INTO MPALA ROAD, RIGHT INTO MOHAWE ROAD, LEFT INTO INGCEBO DRIVE LEFT INTO NKASA ROAD, LEFT INTO MPANGELE ROAD, RIGHT INTO BHEJANE ROAD, RIGHT MPISI ROAD, LEFT INTO NTUZUMA MAIN, LEFT INTO CASTLEHILL DRIVE, LEFT INTO HILLDALE DRIVE, RIGHT INTO BRIARDALE DRIVE, RIGHT INTO INANDA ROAD (M21).					
	STREET, RIGHT RIGHT INTO ZAZ	INTO MPALA ROAD, RIGHT INTO MQHAWE ROAD, LEFT II	NTO INGCE D, LEFT IN1	FURN, TURNING LEFT INTO MQHAWE ROAD, LEFT INTO EGUGWINI BO DRIVE, LEFT INTO NKASA ROAD, RIGHT INTO KHWEZI ROAD, TO ZAZI ROAD, LEFT INTO KHWEZI ROAD, RIGHT INTO NKASA MALANDELA ROAD, INTO INANDA ROAD (M21).		
	ALTERNATIVE F	ROUTE.				
				D (M21) ALONG M21 INTO INANDA HIGHWAY, INTO INANDA ROAD ET, RIGHT INTO FIELD STREET AND PROCEED TO RANK 251 ON		
	1.5. RIGHT INTO	UR 1.5. RIGHT INTO LEOPOLD STREET, RIGHT INTO WARWICK AVENUE AND PROCEED TO RANK 251 IN WARWICK AVENUE (WARWICK AVENUE/OLD DUTCH ROAD TAXI RANK.				

12.3



transport Department: Transport Province of KwaZulu-Natal GAZETTE

LGKZNG28-2021-NOV

REGION: ALL

2206MY220B8S00217196 - NTUZUMA A & B TO BRIDGE CITY: FORWARD ROUTE

FROM NTINI STOP TO NTUZUMA BUS DEPOT AND RETURN, RIGHT TO ROAD 106487 (LOADING AND OFFLOADING OF PASSENGERS) LEFT INTO ROAD 106585 (LOADING AND OFFLOADING), LEFT INTO LNGCEBO DRIVE (LOADING AND OFFLOADING), ALONG INTO LNEBO DRIVE TURN RIGHT INTO MCHAWE ROAD (LOADING AND OFFLOADING), RIGHT TO MPUNGUSHE ROAD (LOADING AND OFFLOADING). LEFT TO LNKASA ROAD (LOADING AND OFFLOADING), TURN LEFT TO MPANGELA ROAD (LOADING AND OFFLOADING), LEFT TO MASA ROAD (LOADING AND OFFLOADING), TURN LEFT TO MPANGELA ROAD (LOADING AND OFFLOADING), LEFT TO MALANDELA ROAD, LEFT TO M25, LEFT INTO NTUZUMA ACCESS LEFT INTO BRIDGE CITY BOULEVARD, RIGHT TO IQOLA ROAD INTO BRIDGE CITY INTEMODAL RANK AND RETURN ALONG THE SAME ROUTE.

ALTERNATE.

FROM NTINI TAXI STOP (INGCEBO DRIVE) PROCEED TO BUS DEPOT AND RETURN WITH LNGCEBO DRIVE, LEFT TO LNKASA ROAD (PICK UP AND DROP OFF PASSENGERS), TURN LEFT TO LMPANGELE ROAD (PICK UP AND DROP OFF PASSENGERS), RIGHT TO MBHEJANE (PICK UP AND DROP PASSENGERS), LEFT INTO MPISI ROAD (PICK UP AND DROP OFF PASSENGERS), RIGHT TO ROAD 106341 (PICK UP AND DROP OFF PASSENGERS), RIGHT TO ROAD 10691 (PICK UP AND DROP OFF PASSENGERS), RIGHT TO ROAD 107106429 (PICKUP DROP OFF PASSENGERS), LEFT TO ROAD 106341 (PICK UP AND DROP OFF PASSENGERS), LEFT TO MPISI ROAD (PICK UP AND DROP OFF PASSENGERS), PROCEED ALONG MPISI ROAD (LEFT TO NTUZUMA MAIN(PICK UP AND DROP OFF PASSENGERS), LEFT TO DUMISANE MAKHAYE DRIVE, LEFT TO M25, LEFT INTO NTUZUMA MAIN ROAD, LEFT TO NTUZUMA ACCESS. LEFT TO BRIDGE CITY BOULEVARD, RIGHT TO IQOLA ROAD, INTO BRIDGE CITY INTERMODAL. AND RETURN ON THE SAME ROUTE.

ALTERNATE.

FROM NTINI TAXI STOP (INGCEBO DRIVE) PROCEED TO NTUZUMA BUS STOP AND RETURN WITH LNGCBO DRIVE, TUM RIGHT INTO 106487 (PICK UP AND DROP PASSENGERS), LEFT TO TURN 1065859 (PICK UP AND DROP OFF PASSENGERS), LEFT INTO LNGEBO DRIVE (PICK UP AND DROP OFF PASSENGERS), RIGHT TO UMGHAWE ROAD (PICK UP AND DROP OFF PASSENGERS), RIGHT TO MPUNGUSHE ROAD (PICK UP AND DROP OFF PASSENGERS), RIGHT TO NKASA ROAD (PICK UP AND DROP OFF PASSENGERS). LEFT TO MPUNGUSHE ROAD (PICK UP AND DROP OFF PASSENGERS), LEFT TO NKASA ROAD (PICK UP AND DROP OFF PASSENGERS). LEFT TO MPANGELA ROAD(LOADING AND OFFLOADING OF PASSENGERS UNTIL OBHUGWINI), LEFT TO MALANDELA RAOD (NO LOADING AND OFFLOADING, LEFT TO M25(NO LOADING OF PASSENGERS), LEFT TO M25, LEFT TO NUZUMA MAIN (OFFLOAD PASSENGERS), LEFT TO NTUZUMA ACCESS, LEFT TO BRIDGE CITY BOULEVARD, RIGHT TO IQOLA ROAD, INTO BRIDGE CITY INTERMODAL TAXI RANK AND RETURN ON THE SAME ROUTE.

ALTERNATE.

FROM NTINI TAXI STOP (INGCEBO DRIVE) RIGHT TO NKASA ROAD (PICK UP AND DROP OFF PASSENGERS) RIHT TO PHINDANGENE ROAD (PICK UP AND DROP OFF PASSENGERS), RIGHT TO MPANGELE ROAD AND RETURN WITH MPANGELE ROAD WHILE REACHING ODAKENI STORE (MPANGELE ROAD) PICK AND DROP OFF PASSENGERS, RIGHT TO BHEJANE ROAD (PICK UP AND DROP OFF PASSENGERS), RIGHT TO IMPISI ROAD (PICK UP AND DROP OFF PASSENGERS), NB RIGHT TO KHANGELA ROAD (PICK UP AND DROP OFF PASSENGERS), RIGHT TO NODWENGU AND RETURN WITH NODWENGU BEFORE REACHING SCHOOL (PICK UP AND DROP OFF PASSENGERS), RIGHT TO NODWENGU AND RETURN WITH NODWENGU BEFORE REACHING SCHOOL (PICK UP AND DROP OFF PASSENGERS), RIGHT TO NODWENGU AND DROP OFF PASSENGERS), LEFT TO 106453 (PICK UP AND DROP OFF PASSENGERS), RIGHT TO 10000 (PICK UP AND DROP OFF PASSENGERS), RIGHT TO NTUZUMA MAIN ROAD (PICK UP AND DROP OFF PASSENGERS), RIGHT TO 108296 (PICK UP AND DROP OFF PASSENGERS), RIGHT INTO DUMISANE MAKHAYE TO M25, LEFT TO NTUZUMA ACCESS, LEFT TO 10810GE CITY BOULEVARD, RIGHT TO IQOLA ROAD INTO BRIDGE CITY INTERMODAL RANK AND RETURN WITH THE SAME ROUTE.

2	transport		GAZETTE LGKZNG28-2021-NOV		
5	Transport Province of KwaZulu-Natal		REGION: ALL		
)	Application Number: APP0133960	2)	Gazette Number: LGKZNG28-2021-NOV		
3)	Applicant: FS NDLOVU ID NO. 7409135421085 Association: INANDA-CROSSROADS TAXI ASSOCIATION	4)	Applicant Address: P.O. BOX961 MOUNT EDGE COMBE 4300		
5)	Existing Licence Holder: WM KUNENE ID NO. 6801265551080	6)	Existing Licence Holder Address: 02 SPARROW ROAD YELLOWWOOD PARK DURBAN KWA-ZULU NATAL 4000		
7)	Type of application: NORMAL TRANSFER	8)	Operating Licence Number: LGKZN1403001422		
9)	Vehicle Type: MINIBUS	10)	1 X 15 (SEATED) + 0 (STANDING)		
11)	Region: GREATER NORTH				
12.1	22060A22060A00054665 - EMTSHEBENI TO MOLWENI VIA EMEPH FROM EMTSHEBHENI TAXI RANK ON M25, STRAIGHT TO P138, LL ROUTE. FROM EMTSHEBHENI TAXI RANK M25, STRAIGHT TO P13 AND RETURN BACK ON THE SAME ROUTE.	EFT DALMEY MAIN	ROAD UNTIL EMEPHINI DAM AND RETURN BACK ON THE SAI		

		transport Department: Transport Province of KwaZulu-Natal		GAZETTE LGKZNG28-2021-NOV REGION: ALL
1)	Application Nur	nber: APP0134057	2)	Gazette Number: LGKZNG28-2021-NOV
3)	Applicant: P JA ID NO. 7209205 Association: PH	NAKEEPERSAD 203086 IOENIX TAXI ASSOCIATION	4)	Applicant Address: 21 BLACKHAVEN GROVE PHOENIX 4068
5)	Existing Licenc ID NO. 45120950	e Holder: J RAMPERSAAD)90080	6)	Existing Licence Holder Address: 57 SWALLOWHAVEN ROAD FORESTHAVEN PHOENIX 4068
7)	Type of application	tion: NORMAL TRANSFER	8)	Operating Licence Number: LGKZN1403002173
9)	Vehicle Type: M	INIBUS	10)	1 X 15 (SEATED) + 0 (STANDING)
11)	Region: GREAT	ER NORTH	-	
12.1	FROM PHOENIX PHOENIX HIGHV PASSENGERS, I UP PASSENGEF RIGHT TO WHIT	VAY, PICK UP PASSENGERS, RIGHT TO LONG BURY, P LEFT TO FERNHAM DRIE, PICK UP PASSENGERS INTO IS, RIGHT TO ABERDARE DRIVE PICK UP PASSENGER: E HOUSE AND RETURN TO PHOENIX ON THE SAME RC	ICK UP PASSE INDUSTRIAL F S RIGHT TO PH	EFT TO LONGCROFT ROAD, PICK UP PASSENGERS, RIGHT TO INGERS, CROSS PHOENIX HIGHWAY TO LENHAM DRIVE PICK UP PARK DRIVE PICK UP PASSENGERS LEFT TO HUNSLET DRIVE PICK HOENIX HIGHWAY, PICK UP PASSENGERS TO HILLHEAD DRIVE
12.2	KZPRERC2759447 - INNER CIRCLE UNIT 1, 2, 3, 4, 7 AND 8 FROM PHOEMIX TAXI RANK NO.86, LEFT TO LONGCROFT PICK UP PASSENGERS, RIGHT TO PHOENIX HIGHWAY PICK UP PASSENGERS, RIGHT TO RIDGECROTT DRIVE PICK UP PASSENGERS, RIGHT TO LONGBURRY DRIVE PICK UP PASSENGERS, LEFT TO CROFTBURY DRIVE PICK UP PASSENGERS, LEFT TO EASTBURY DRIVE PICK UP PASSENGERS, RIGHT TO WHITE HOUSE SHOPPING CENTRE. FROM WHITE HOUSE SHOPPING CENTRE INTO R103 LEFT INTO PHOENIX HIGHWAY, LEFT TO GREENBURY DRIVE, LEFT TO DALEVIEW DRIVE, LEFT TO STONEBRIDGE DRIVE, LEFT TO STONEBRIDGE DRIVE, LEFT TO CARDINAL ROAD, RIGHT TO STONEBRIDGE DRIVE, LEFT TO ACARA STREET, LEFT TO STONEBRIDGE DRIVE, LEFT TO PHOENIX HIGHWAY, RIGHT TO PHONDA INTO PHOENIX PLAZA TAXI RANK NO.86.			
12.3	KZPRERC2759496 - INNER CIRCLE UNIT 1, 2, 3, 4, 5, 6, 7, 8, 9, 10, 11, 12 AND 13 FROM PHOENIX TAXI RANK NO. 86 TO PANDORA ROAD, RIGHT TO LONGCROFT PICK UP PASSENGERS, RIGHT TO LONGBURY DRIVE PICK UP PASSENGERS, INTO LENHAM DRIVE PICK UP PASSENGERS, LEFT TO WHETSTONE DRIVE, PICK UP PASSENGERS, LEFT TO BROOKSTONE DRIVE PICK UP PASSENGERS AND RETURN AT THE CLINIC, PICK UP PASSENGERS, LEFT TO FERNHAM DRIVE PICK UP PASSENGERS, LEFT TO PHOENIX INDUTRIAL PARK PICK UP PASSENGERS RIGHT TO PHOENIX HIGHWAY PICK UP PASSENGERS LEFT TO CLAYFIELD DRIVE PICK UP PASSENGERS, LEFT TO CRANBROOK DRIVE PICK UP PASSENGERS, RIGHT TO ROCKFORD DRIVE, LEFT TO REDBURY DRIVE, LEFT TO RUSTON PLACE PICK UP PASSENGERS, LEFT TO PHOENIX HIGHWAY PICK UP PASSENGERS, RIGHT TO RO103 INTO WHITE HOUSE AND RETURN ON THE SAME ROUTE.			
12.4	KZPRERC2759545 - INNER CIRCLE UNTI 13, 14, 15 AND 16 FROM PHOENIX PLAZA TAXI RANK NO.86, RIGHT TO PANDORA STREET PICK UP PASSENGERS, RIGHT TO PHATHEON STREET PICK UP PASSENGERS, RIGHT TO J G CHAMPION DRIVE PICK UP PASSENGERS, RIGHT TO BRAISFORD AVENUE PICK UP PASSENGERS INTO TATFORD AVENUE PICK UP PASSENGERS, LEFT TO NUEFORD AVENUE PICK UP PASSENGERS, LEFT TO SUNFORD AVENUE PICK UP PASSENGERS, RIGHT TO LENHAM DRIVE PICK UP PASSENGERS, LEFT TO NORTHCROFT AVENUE PICK UP PASSENGERS LEFT TO AVELUE PICK UP PASSENGERS, RIGHT TO LENHAM DRIVE PICK UP PASSENGERS, LEFT TO NORTHCROFT AVENUE PICK UP PASSENGERS LEFT TO AVELUE PICK UP PASSENGERS, RIGHT TO LENHAM DRIVE PICK UP PASSENGERS, LEFT TO NORTHCROFT AVENUE PICK UP PASSENGERS LEFT TO NORTHCROFT DRIVE PICK UP PASSENGERS, LEFT TO ESLEEN CRESCENT PICK UP PASSENGERS RIGHT TO NUEFFLEEN ROAD PICK UP PASSENGERS RIGHT TO LENHAM DRIVE PICK UP PASSENGERS, LEFT TO WESTHAM DRIVE, PICK UP PASSENGERS RIGHT TO HEXHAM ROAD, PICK UP PASSENGERS, LEFT TO IVERHAM ROAD, PICK UP PASSENGERS RIGHT TO CHIPPENHAM ROAD PICK UP PASSENGERS LEFT TO HEXHAM ROAD PICK UP PASSENGERS AND TURN BACK AT KWAMAMBA STORES ON WESTHAM ROAD PICK UP PASSENGERS LEFT TO HEXHAM ROAD PICK UP PASSENGERS RIGHT TO BROKSFERR ROAD, PICK UP PASSENGERS RIGH TO TOTTENHAM PLACE, PICK UP PASSENGERS LEFT TO HEXHAM, LEFT TO TWICKENHAM PLACE PICK UP PASSENGERS LEFT TO HEXAM, LEFT TO VESTHAM ROAD PICK UP PASSENGERS LEFT TO HEXHAM, ROAD PICK UP PASSENGERS RIGHT O TOTTENHAM PLACE, PICK UP PASSENGERS RIGHT TO ZOTTENHAM PLACE, PICK UP PASSENGERS RIGHT TO LENHAM PLACE PICK UP PASSENGERS LEFT TO HEXAM, LEFT TO PHONDARY RIGHT OF TO PHATHEON INTO PHOENIX PLAZA TAXI RANK NO.86.			
12.5	PASSENGERS LEFT TO POIDENIX HIGHWAY RIGHT TO PHATHEON INTO PHODIX PLAZA TAXI RANK NO.66. KZPRERC2759594 - PALM VIEW ROUTE INNER CIRCLE UNIT 20, 21, 23 AND 25 FROM PHOENIX PLAZA TAXI RANK NO.86 LEFT TO PERGUSUS ROAD PICK UP PASSENGERS, RIGHT TO PHOENIX HIGHWAY PICK UP PASSENGERS, LEFT TO HANNAFORD DRIVE PICK UP PASSENGERS, RIGHT TO CANEHAVEN DRIVE PICK UP PASSENGERS, RIGHT TO JG CHAMPION DRIVE PICK UP PASSENGERS, LEFT TO PALMVIEW DRIVE PICK UP PASSENGERS, RIGHT TO TRENANCE PARK DRIVE PICK UP PASSENGERS, LEFT TO CANTAL PARK DRIVE PICK UP PASSENGERS LEFT TO PALMVIEW DRIVE PICK UP PASSENGERS RIGHT TO JG CHAMPION DRIVE PICK UP PASSENGERS, LEFT TO CANEHAVEN DRIVE PICK UP PASSENGERS, LEFT TO HANNAFORD DRIVE PICK UP PASSENGERS RIGHT TO HOENIX HIGHWAY PICK UP PASSENGERS, LEFT TO LONGCROFT, RIGHT TO PANDORA ROAD TO PHOENIX TAXI RANK NO.86 IN PHOENIX PLAZA.			
12.6	KZPRERC2759643 - TERRANCE MANOR ROUTE UNTI 15, 19, 20, 23 AND 24 FROM PHOENIX PLAZA RANK NO.86 PICK UP PASSENGERS, RIGHT TO PANDORA ROAD PICK UP PASSENGERS RIGHT TO PHARTHENON STREET PICK UP PASSENGERS RIGHT TO CHARTFORD DRIVE PCICK UP PASSENGERS, RIGHT TO CHARTFORD DRIVE PICK UP PASSENGERS, LEFT TO SUNFORD DRIVE PICK UP PASSENGERS, RIGHT TO ALLENFORD DRIVE PICK UP PASSENGERS, LEFT TO DIPSIDE ROAD PICK UP PASSENGERS, LEFT TO HANNAFORD DRIVE PICK UP PASSENGERS, LEFT TO CANEHAVEN DRIVE PICK UP PASSENGERS, INTO BROOKDALE DRIVE PICK UP PASSENGERS, LEFT TO CARDHAM DRIVE AND RETURN ON CARDHAM DRIVE TO JOIN CRESTBROOK DRIVE, LEFT TO PALMVIEW DRIVE PICK UP PASSENGERS, I DT TENANCE PARK DRIVE PICK UP PASSENGERS, RIGHT TO CENTRAL PARK DRIVE PICKUP PASSENGERS, RIGHT TOPALMVIEW DRIVE PICKUP PASSENGERS, RIGHT TO CRESTBROOK DRIVE PICK UP PASSENGERS, RIGHT TOPALMVIEW DRIVE DICKUP PICK UP PASSENGERS, RIGHT TO CANEHAVEN DRIVE FICK UP PASSENGERS, RIGHT TOPALMVIEW DRIVE DICKUP PICK UP PASSENGERS, RIGHT TO CANEHAVEN DRIVE PICK UP PASSENGERS, RIGHT TOPALMVIEW DRIVE DICKUP PICK UP PASSENGERS, RIGHT TO CANEHAVEN DRIVE PICK UP PASSENGERS, RIGHT TOPALMVIEW DRIVE PICKUP PICK UP PASSENGERS, RIGHT TO CANEHAVEN DRIVE PICK UP PASSENGERS, RIGHT TOPALMVIEW DRIVE PICKUP PICK UP PASSENGERS, RIGHT TO TANNAFORD DRIVE PICK UP PASSENGERS, RIGHT TO PALMVIEW DRIVE PICKUP PICK UP PASSENGERS, RIGHT TO TANNAFORD DRIVE PICK UP PASSENGERS, RIGHT TO PASSENGERS, LEFT TO LONGCROFT, RIGHT TO PANDORA STREET TO PHOENIX TAXI RANK NO.86 IN PHOENIX PLAZA.			
12.7	FROM PHOENIX HIGHWAY PICK RUDMORE DRIV PASSENGERS, I PICK UP PASSE HANNAFORD DF	UP PASSENGERS, LEFT TO STANMORE DRIVE PICK UI E PICK UP PASSENGERS, LEFT TO FORESTHAVEN DR LEFT TO JG CHAMPION PICK UP PASSENGERS, LEFT NGERS, LEFT TO CANEHAVEN DRIVE PICK UP PASSEN	P PASSENGER IVE PICK UP F O CANEHAVE IGERS, LEFT 1	TO PARTHENON PICK UP PASSENGERS, RIGHT TO PHOENIX IS, LEFT TO GROVE END DRIVE PICK UP PASSENGERS, LEFT TO ASSENGERS, RIGHT TO VIEWHAVEN DRIVE PICK UP N DRIVE PICK UP PASSENGERS, LEFT TO FOREST HAVEN DRIVE TO FOREST HAVEN DRIVE PICK UP PASSENGERS, RIGHT TO PASSENGERS, LEFT TO LONGCROFT, RIGHT TO PANDORA ROAD

		transport Department: Transport Province of KwaZulu-Nata	GAZETTE LGKZNG28-2021-NOV REGION: ALL
12.8	FROM PHOENIX WHITEHOUSE P LEFT TO M27 (J/ PHOENIX TO VE FROM PHOENIX PASSENGERS R UP PASSENGERS STREET TAXI R/ RETURN ROUTE	ICK UP POINT, PICK UP PASSENGERS ABU NGCOBO DRIVE) INTO IRELAND S RULAM (ALTERNATIVE ROUTE) TAXI RANK NO.86 PICK UP PASSENG IGHT TO INDUSTRIAL PARK PICK UP I IS, LEFT TO JG CHAMPION DRIVE PICI ANK IN VERULAM. E STREET TAXI RANK IN VERULAM, INT	HIGHWAY PCIK UP PASSENGER, TO RANK NO.103 PICK UP PASSENGERS, RIGHT TO CONTINUE TO MT EDGECOMBE PICK UP POINT PICK UP PASSENGERS CONTINUE ON R103, TREET VERULAM AND RETURN ON THE SAME ROUTE. ERS LEFT TO PEGASUS STREET PICK UP PASSENGERS LEFT TO PHOENIX HIGHWAY PCIK UP PASSENGERS, RIGHT TO FERNHAM DRIVE PICK UP PASSENGERS, LEFT TO LENHAM DRIVE PICK K UP PASSENGERS, LEFT TO R102 (GOPALAL HURBANS) RIGHT TO M27, LEFT RO IRELNAD
12.9	FROM PHOENIX PARTHENON PIO	CK UP PASSENGERS RIGHT TO PHOE	PICK UP PASSENGERS LEFT TO PANDORA STREET PICK UP PASSENGERS LEFT TO NIX HIGHWAY PICK UP PASSENGERS RIGHT TO R102, LEFT TO SIPHOSETHU ROAD, LEFT TO OMBE AND RETURN TO PHOENIX PLAZA TAXI RANK NO.86 IN PHOENIX PLAZA ON THE SAME
12.10	FROM PHOENIX PARTHENON PIC FLANDERS DRIV STREET, LEFT T RANK 39 IN DUR FROM BRAMFIS RANK 57 IN DUR FROM JULIUS N RANK 250 IN DU	CK UP PASSENGERS, RIGHT TOPHOE (F., INTO M41, RIGHT INTO BRAMFISHE O A B XUMA STREET INTO RANK NO. 7 IBAN HER ROAD LEFT TO GREY STREET LE IBAN YERERE AVENUE RIGHT TO MARKET RBAN HER ROAD INTO DAVID WEBSTER STI	PICK UP PASSENGERS, LEFT TO PANDORA STREET PICK UP PASSENGERS, LEFT TO NIX HIGHWAY PICK UP PASSENGERS, RIGHT TO R102, LEFT TO SIPHOSETHU ROAD, LEFT TO R ROAD, LEFT TO SOLDIERS WAY LEFT TO DENNIS HURLEY STREET, LEFT TO INGCUCE 9 IN DURBAN. FT TO PRINCE EDWARD STREET TO RANK NO.39 IN DURBAN AND RETURN TO PHOENIX. ROAD RIGHT TO JOHANNES NKOSI STREET TO RANK 57 IN DURBAN AND RETURN TO PHOENIX. REET RIGHT TO JULIUS NYERERE AVENUE, RIGHT TO MARKET ROAD TAXI RANKNO.250 AND

		transport Department: Transport Province of KwaZulu-Natal		GAZETTE LGKZNG28-2021-NOV REGION: ALL
1)	Application Nur	nber: APP0134058	2)	Gazette Number: LGKZNG28-2021-NOV
3)	Applicant: V JA ID NO. 7408165 Association: PH		4)	Applicant Address: 62 SUNFORD DRIVE PHOENIX 4066
5)	Existing Licenc ID NO. 45120950	e Holder: J RAMPERSAAD)90080	6)	Existing Licence Holder Address: 57 SWALLOWHAVEN ROAD FORESTHAVEN PHOENIX 4068
7)	Type of application	tion: NORMAL TRANSFER	8)	Operating Licence Number: LGKZN1403002329
9)	Vehicle Type: M	INIBUS	10)	1 X 15 (SEATED) + 0 (STANDING)
11)	Region: GREAT	ER NORTH		
12.1	FROM PHOENIX PHOENIX HIGHV PASSENGERS, I UP PASSENGEF RIGHT TO WHIT	VAY, PICK UP PASSENGERS, RIGHT TO LONG BURY, PI LEFT TO FERNHAM DRIE, PICK UP PASSENGERS INTO II IS, RIGHT TO ABERDARE DRIVE PICK UP PASSENGERS E HOUSE AND RETURN TO PHOENIX ON THE SAME ROL	CK UP PASSE NDUSTRIAL F RIGHT TO PH	EFT TO LONGCROFT ROAD, PICK UP PASSENGERS, RIGHT TO INGERS, CROSS PHOENIX HIGHWAY TO LENHAM DRIVE PICK UP PARK DRIVE PICK UP PASSENGERS LEFT TO HUNSLET DRIVE PICK HOENIX HIGHWAY, PICK UP PASSENGERS TO HILLHEAD DRIVE
12.2	KZPRERC2759447 - INNER CIRCLE UNIT 1, 2, 3, 4, 7 AND 8 FROM PHOEMIX TAXI RANK NO.86, LEFT TO LONGCROFT PICK UP PASSENGERS, RIGHT TO PHOENIX HIGHWAY PICK UP PASSENGERS, RIGHT TO RIDGECRORT DRIVE PICK UP PASSENGERS, RIGHT TO LONGBURRY DRIVE PICK UP PASSENGERS, LEFT TO CROFTBURY DRIVE PICK UP PASSENGERS, LEFT TO EASTBURY DRIVE PICK UP PASSENGERS, RIGHT TO WHITE HOUSE SHOPPING CENTRE. FROM WHITE HOUSE SHOPPING CENTRE INTO R103 LEFT INTO PHOENIX HIGHWAY, LEFT TO GREENBURY DRIVE, LEFT TO DALEVIEW DRIVE, LEFT TO STONEBRIDGE DRIVE, LEFT TO RISEGATE DRIVE, LEFT TO STONEBRIDGE DRIVE AGAIN, RIGHT TO GREENBURY DRIVE, LEFT TO TOWER ROAD, LEFT TO CARDINAL ROAD, RIGHT TO STONEBRIDGE DRIVE, LEFT TO ACARA STREET, LEFT TO STONEBRIDGE DRIVE, LEFT TO PHOENIX HIGHWAY, RIGHT TO PANDORA INTO PHOENIX PLAZA TAXI RANK NO.86.			
12.3	KZPRERC2759496 - INNER CIRCLE UNIT 1, 2, 3, 4, 5, 6, 7, 8, 9, 10, 11, 12 AND 13 FROM PHOENIX TAXI RANK NO. 86 TO PANDORA ROAD, RIGHT TO LONGCROFT PICK UP PASSENGERS, RIGHT TO LONGBURY DRIVE PICK UP PASSENGERS, INTO LENHAM DRIVE PICK UP PASSENGERS, LEFT TO WHETSTONE DRIVE, PICK UP PASSENGERS, LEFT TO BROOKSTONE DRIVE PICK UP PASSENGERS AND RETURN AT THE CLINIC, PICK UP PASSENGERS, LEFT TO FERNHAM DRIVE PICK UP PASSENGERS, LEFT TO PHOENIX INDUTRIAL PARK PICK UP PASSENGERS RIGHT TO PHOENIX HIGHWAY PICK UP PASSENGERS LEFT TO CLAYFIELD DRIVE PICK UP PASSENGERS, LEFT TO CRANBROOK DRIVE PICK UP PASSENGERS, RIGHT TO ROCKFORD DRIVE, LEFT TO REDBURY DRIVE, LEFT TO RUSTON PLACE PICK UP PASSENGERS, LEFT TO PHOENIX HIGHWAY PICK UP PASSENGERS, RIGHT TO RO103 INTO WHITE HOUSE AND RETURN ON THE SAME ROUTE.			
12.4	KZPRERC2759545 - INNER CIRCLE UNTI 13, 14, 15 AND 16 FROM PHOENIX PLAZA TAXI RANK NO.86, RIGHT TO PANDORA STREET PICK UP PASSENGERS, RIGHT TO PHATHEON STREET PICK UP PASSENGERS, RIGHT TO J G CHAMPION DRIVE PICK UP PASSENGERS, RIGHT TO BRAISFORD AVENUE PICK UP PASSENGERS INTO TATFORD AVENUE PICK UP PASSENGERS, LEFT TO NUEPCR DAVENUE PICK UP PASSENGERS, LEFT TO SUNFORD AVENUE PICK UP PASSENGERS, RIGHT TO LENHAM DRIVE PICK UP PASSENGERS, LEFT TO NORTHCROFT AVENUE PICK UP PASSENGERS LEFT TO AVELUE NCRESCENT PICK UP PASSENGERS, RIGHT TO LENHAM DRIVE PICK UP PASSENGERS, LEFT TO NORTHCROFT AVENUE PICK UP PASSENGERS LEFT TO AVELEN CRESCENT PICK UP PASSENGERS, RIGHT TO NEDLEN ROAD PICK UP PASSENGERS, RIGHT TO ESLEEN CRESCENT PICK UP PASSENGERS RIGHT TO LENHAM DRIVE PICK UP PASSENGERS, LEFT TO WESTHAM DRIVE, PICK UP PASSENGERS RIGHT TO NEUFLIER ROAD PICK UP PASSENGERS RIGHT TO LENHAM ROAD, PICK UP PASSENGERS, LEFT TO WESTHAM ROAD, PICK UP PASSENGERS RIGHT TO HEXHAM ROAD, PICK UP PASSENGERS, RIGHT TO VERHAM ROAD, PICK UP PASSENGERS RIGHT TO CHIPPENHAM ROAD, PICK UP PASSENGERS RIGHT TO WESTHAM ROAD PICK UP PASSENGERS RIGHT TO BROKSFERR ROAD, PICK UP PASSENGERS RIGH TO TOTTENHAM PLACE, PICK UP PASSENGERS LEFT TO HEXHAM ROAD, PICK UP PASSENGERS RIGHT TO BROKSFERR ROAD, PICK UP PASSENGERS RIGH TO TOTTENHAM PLACE, PICK UP PASSENGERS LEFT TO HEXHAM, LEFT TO TWICKENHAM PLACE PICK UP PASSENGERS LEFT TO HEXAM, LEFT TO VESTHAM ROAD PICK UP PASSENGERS LEFT TO LENHAM PLACE PICK UP PASSENGERS RIGHT TO JG CHAMPION DRIVE PICK UP PASSENGERS RIGH TO TOTTENHAM PLACE, PICK UP PASSENGERS LEFT TO LENHAM PLACE PICK UP PASSENGERS RIGHT TO JG CHAMPION DRIVE PICK UP PASSENGERS RIGH TO TOTTENHAM PLACE, PICK UP PASSENGERS, LEFT TO LENHAM, NO.86.			
12.5	KZPRERC2759594 - PALM VIEW ROUTE INNER CIRCLE UNIT 20, 21, 23 AND 25 FROM PHOENIX PLAZA TAXI RANK NO.86 LEFT TO PERGUSUS ROAD PICK UP PASSENGERS, RIGHT TO PHOENIX HIGHWAY PICK UP PASSENGERS, LEFT TO HANNAFORD DRIVE PICK UP PASSENGERS, RIGHT TO CANEHAVEN DRIVE PICK UP PASSENGERS, RIGHT TO JG CHAMPION DRIVE PICK UP PASSENGERS, LEFT TO PALMVIEW DRIVE PICK UP CK UP PASSENGERS, RIGHT TO JG CHAMPION DRIVE PICK UP PASSENGERS, LEFT TO PALMVIEW DRIVE DRIVE PICK UP PASSENGERS, RIGHT TO JG CHAMPION DRIVE PICK UP PASSENGERS, LEFT TO PALMVIEW DRIVE DRIVE PICK UP PASSENGERS RIGHT TO JG CHAMPION DRIVE PICK UP PASSENGERS, LEFT TO CANEHAVEN DRIVE PICK UP PASSENGERS, LEFT TO HANNAFORD DRIVE PICK UP PASSENGERS RIGHT TO JG CHAMPION DRIVE PICK UP PASSENGERS, LEFT TO LONGCROFT, RIGHT TO PALMVIEW DRIVE PICK UP PASSENGERS RIGHT TO JG CHAMPION DRIVE PICK UP PASSENGERS, LEFT TO LONGCROFT, RIGHT TO PANDORA ROAD TO PHOENIX TAXI RANK NO.86 IN PHOENIX PLAZA.			
12.6	KZPRERC2759643 - TERRANCE MANOR ROUTE UNTI 15, 19, 20, 23 AND 24 FROM PHOENIX PLAZA RANK NO.86 PICK UP PASSENGERS, RIGHT TO PANDORA ROAD PICK UP PASSENGERS RIGHT TO PHARTHENON STREET PICK UP PASSENGERS RIGHT TO CHARTFORD DRIVE PCICK UP PASSENGERS, RIGHT TO CHARTFORD DRIVE PICK UP PASSENGERS, LEFT TO SUNFORD DRIVE PICK UP PASSENGERS, RIGHT TO ALLENFORD DRIVE PICK UP PASSENGERS, LEFT TO DIPSIDE ROAD PICK UP PASSENGERS, LEFT TO HANNAFORD DRIVE PICK UP PASSENGERS, LEFT TO CANEHAVEN DRIVE PICK UP PASSENGERS, INTO BROOKDALE DRIVE PICK UP PASSENGERS, LEFT TO CARDHAM DRIVE AND RETURN ON CARDHAM DRIVE TO JOIN CRESTBROOK DRIVE, LEFT TO PALMVIEW DRIVE PICK UP PASSENGERS, TO TENANCE PARK DRIVE PICK UP PASSENGERS, RIGHT TO CENTRAL PARK DRIVE PICKUP PASSENGERS, RIGHT TOPALMVIEW DRIVE PICKUP PASSENGERS, RIGHT TO CRESTBROOK DRIVE PICK UP PASSENGERS, RIGHT TOPALMVIEW DRIVE DICKUP PICK UP PASSENGERS, RIGHT TO CANEHAVEN DRIVE FICK UP PASSENGERS, RIGHT TOPALMVIEW DRIVE DICKUP PICK UP PASSENGERS, RIGHT TO CRESTBROOK DRIVE PICK UP PASSENGERS, RIGHT TOPALMVIEW DRIVE DICKUP PICK UP PASSENGERS, RIGHT TO CRESTBROOK DRIVE PICK UP PASSENGERS, RIGHT TOPALMVIEW DRIVE DICKUP PICK UP PASSENGERS, RIGHT TO CRESTBROOK DRIVE PICK UP PASSENGERS, RIGHT TOPALMVIEW DRIVE DICKUP PICK UP PASSENGERS, RIGHT TO TOPADD DRIVE PICK UP PASSENGERS, RIGHT TOPALMVIEW DRIVE PICKUP PICK UP PASSENGERS, RIGHT TO TANDAFORD DRIVE PICK UP PASSENGERS, RIGHT TO PADENIX HIGHWAY, PICK UP PASSENGERS, LEFT TO LONGCROFT, RIGHT TO PANDORA STREET TO PHOENIX TAXI RANK NO.86 IN PHOENIX PLAZA.			
12.7	FROM PHOENIX HIGHWAY PICK RUDMORE DRIV PASSENGERS, I PICK UP PASSE HANNAFORD DF	UP PASSENGERS, LEFT TO STANMORE DRIVE PICK UP "E PICK UP PASSENGERS, LEFT TO FORESTHAVEN DRI" LEFT TO JG CHAMPION PICK UP PASSENGERS, LEFT TO NGERS, LEFT TO CANEHAVEN DRIVE PICK UP PASSEN	PASSENGER VE PICK UP F CANEHAVE GERS, LEFT 1	TO PARTHENON PICK UP PASSENGERS, RIGHT TO PHOENIX IS, LEFT TO GROVE END DRIVE PICK UP PASSENGERS, LEFT TO PASSENGERS, RIGHT TO VIEWHAVEN DRIVE PICK UP N DRIVE PICK UP PASSENGERS, LEFT TO FOREST HAVEN DRIVE TO FOREST HAVEN DRIVE PICK UP PASSENGERS, RIGHT TO PASSENGERS, LEFT TO LONGCROFT, RIGHT TO PANDORA ROAD

		transport Department: Transport Province of KwaZulu-Nata	GAZETTE LGKZNG28-2021-NOV REGION: ALL
12.8	FROM PHOENIX WHITEHOUSE P LEFT TO M27 (J/ PHOENIX TO VE FROM PHOENIX PASSENGERS R UP PASSENGERS STREET TAXI R/ RETURN ROUTE	ICK UP POINT, PICK UP PASSENGERS ABU NGCOBO DRIVE) INTO IRELAND S RULAM (ALTERNATIVE ROUTE) TAXI RANK NO.86 PICK UP PASSENG IGHT TO INDUSTRIAL PARK PICK UP I IS, LEFT TO JG CHAMPION DRIVE PICI ANK IN VERULAM. E STREET TAXI RANK IN VERULAM, INT	HIGHWAY PCIK UP PASSENGER, TO RANK NO.103 PICK UP PASSENGERS, RIGHT TO CONTINUE TO MT EDGECOMBE PICK UP POINT PICK UP PASSENGERS CONTINUE ON R103, TREET VERULAM AND RETURN ON THE SAME ROUTE. ERS LEFT TO PEGASUS STREET PICK UP PASSENGERS LEFT TO PHOENIX HIGHWAY PCIK UP PASSENGERS, RIGHT TO FERNHAM DRIVE PICK UP PASSENGERS, LEFT TO LENHAM DRIVE PICK K UP PASSENGERS, LEFT TO R102 (GOPALAL HURBANS) RIGHT TO M27, LEFT RO IRELNAD
12.9	FROM PHOENIX PARTHENON PIO	CK UP PASSENGERS RIGHT TO PHOE	PICK UP PASSENGERS LEFT TO PANDORA STREET PICK UP PASSENGERS LEFT TO NIX HIGHWAY PICK UP PASSENGERS RIGHT TO R102, LEFT TO SIPHOSETHU ROAD, LEFT TO OMBE AND RETURN TO PHOENIX PLAZA TAXI RANK NO.86 IN PHOENIX PLAZA ON THE SAME
12.10	FROM PHOENIX PARTHENON PIC FLANDERS DRIV STREET, LEFT T RANK 39 IN DUR FROM BRAMFIS RANK 57 IN DUR FROM JULIUS N RANK 250 IN DU	CK UP PASSENGERS, RIGHT TOPHOE (F., INTO M41, RIGHT INTO BRAMFISH) O A B XUMA STREET INTO RANK NO. : BAN HER ROAD LEFT TO GREY STREET LE BAN YERERE AVENUE RIGHT TO MARKET RBAN HER ROAD INTO DAVID WEBSTER STI	PICK UP PASSENGERS, LEFT TO PANDORA STREET PICK UP PASSENGERS, LEFT TO NIX HIGHWAY PICK UP PASSENGERS, RIGHT TO R102, LEFT TO SIPHOSETHU ROAD, LEFT TO R ROAD, LEFT TO SOLDIERS WAY LEFT TO DENNIS HURLEY STREET, LEFT TO INGCUCE 9 IN DURBAN. FT TO PRINCE EDWARD STREET TO RANK NO.39 IN DURBAN AND RETURN TO PHOENIX. ROAD RIGHT TO JOHANNES NKOSI STREET TO RANK 57 IN DURBAN AND RETURN TO PHOENIX. REET RIGHT TO JULIUS NYERERE AVENUE, RIGHT TO MARKET ROAD TAXI RANKNO.250 AND

		transport Department: Transport Province of KwaZulu-Natal		GAZETTE LGKZNG28-2021-NOV REGION: ALL
1)	Application Nun	nber: APP0134051	2)	Gazette Number: LGKZNG28-2021-NOV
3)	Applicant: EE Z ID NO. 53101156 Association: ST		4)	Applicant Address: D671 KWA DABEKA TOWNSHIP CLERMONT CLERNAVILL 3610
5)	Existing Licence ID NO. NOT APF	e Holder: NOT APPLICABLE LICABLE	6)	Existing Licence Holder Address: NOT APPLICABLE
7)	Type of applicat	ion: NEW OPERATING LICENCE	8)	Operating Licence Number: LGKZN1503000997
9)	Vehicle Type: M	INIBUS	10)	1 X 15 (SEATED) + 0 (STANDING)
11)	Region: DURBA	NWEST		
12.1	FROM APPROVE HOSPITAL ROAL LEFT INTO M1 (F RIGHT INTO ALLE INTO ANDERSOI FROM ST WEND ROAD), TURN LE HOSPITAL ROAL INTO CIRCUIT R MAIN ROAD, TUI WENDOLINS TA FROM ST WEND INTO M1 (RICHM RANK AND BACI WESTMEAD RO, (RICHMOND RO, LUGAND TAXI F FROM ST WEND TURN LEFT INT(HOSPITAL TAXI) INTO WESTMEA	D. LEFT INTO MARIANHILL HOSPITAL TAXI RANK AND BACK. RICHMOND ROAD) TURN LEFT INTO WESTMEAD ROAD, TURN XANDER ROAD, TURN LEFT INTO M1 (RICHMOND ROAD) BE N TAXI RANK AND BACK TO ST WENDOLINS TAXI RANK. OLINS TAXI RANK ALONG KLAARWATER ROAD TO KLAARW FT INTO ABBOT FRANCIS ROAD, TURN RIGHT INTO HOSPIT J. TURN LEFT INTO ABBOT FRANCIS ROAD, TURN LEFT INTO AD, TURN LEFT INTO ABBOT FRANCIS ROAD, TURN RIGHT INTO AND RR RIGHT INTO ANDERSON ROAD STRAIGHT INTO ANDERS XI RANK. OLINS TAXI RANK INTO KLAARWATER ROAD, RIGHT INTO D IOND ROAD), TURN LEFT INTO ABBOT FRANCIS ROAD, TURN (INTO HOSPITAL ROAD, TURN LEFT INTO ABOT FRANCIS AD, TURN RIGHT INTO CIRCUIT ROAD, TURN RIGHT INTO ANDERS XI RANK.	INTO HO N RIGHT COMING ATER, TI AL ROAL D M1 (RIG LEXANDE LEXANDE N RIGHT ROAD, T ARK RO SON RO/ ANK. OAD TUI ROAD, T BBOT FIF	ROAD TO LUGANDA, TURN LEFT INTO INTAKE ROAD, TURN LEFT INTO HOSPITAL ROAD, LEFT INTO MARIANHILL HOSPITAL TAXI URN LEFT INTO M1 (RICHMOND ROAD) TURN LEFT INTO AD, TURN RIGHT INTO ALEXANDER ROAD, TURN LEFT INTO M1 AD STRAIGHT INTO ANDERSON TAXI RANK AND BACK INTO RN RIGHT TO THORNTREE AVENUE JOINING SAVANNA DRIVE,

		transport Department: Transport		GAZETTE LGKZNG28-2021-NOV REGION: ALL	
	SAUL SAUL	Province of KwaZulu-Natal		REGION. ALL	
1) 3)	Applicant: S DU ID NO. 89081811		2) 4)	Gazette Number: LGKZNG28-2021-NOV Applicant Address: A117 UNIT 1 NORTH MNGADI ROAD MPUMALANGA	
5)	Existing Licence ID NO. 66082455	e Holder: PT DUMA 563089	6)	3699 Existing Licence Holder Address: P O BOX11701 HAMMERSDALE KWAZULU NATAL KWA-ZULU NATAL 3700	
7)	Type of applicat	tion: DECEASED TRANSFER AND NEW OPERATING	8)	Operating Licence Number: LKNKZN0118661	
9) 11)	Vehicle Type: M Region: DURBA		10)	1 X 9-16 (SEATED) + 0 (STANDING)	
12.1	22065P22068T10	0052032 - MPUMALANGA - PIETERMARITZBURG (VIA CHURCH	STREE	ET).	
		/I MPUMALANGA, P385, N3, N3/P338 (UMLAAS ROAD) INTERC KWANA (EAST), BOOM STREET TO BOOM / RETIEF TAXI TEF		. N3, MARKET ROAD INTERCHANGE, N3, BHAMBATHA (GREYTOWN), (KPC0013).	
		OM BOOM / TAXI TERMINAL (KPC0013), BOOM STREET, MAS HANGE, N3, P385.	UKWAN	A STREET (EAST), ECHO ROAD, ORTHMANN, N3, N3/P338 (UMLAAS	
	ALTERNATIVE -	INBOUND			
	P338 (UMLAAS F BOOM. (B) P385, N3, P4 P338 (UMLAAS F	ROAD) INTERCHANGE, N3, MARKET ROAD INTERCHANGE, N 18, CHURCH STREET, VR PLANK SQUARE (CAMPERDOWN T	3, BHAN AXI RAN	IK KPX0021, VR PLANK SQUARE, SHEPSTONE, BISHOP, P418, N3 / IBATHA (GREYTOWN), CHURCH STREET, MASUKWANA (EAST), IK KPX 0021), VR PLANK SQUARE, SHEPSTONE, BISHOP, P418, N3 / TAGE, CHATTERTON, BOSHOFF, BOOM STREET, RETIEF STREET,	
	ALTERNATIVE -				
		ET, MASUKWANA (EAST), ECHO, ORTHMANN, N3, N3 / P338 (STONE, BISHOP, P418, N3, P385.	UMLAAS	6 ROAD) INTERCHANGE, P418, CHURCH STREET, VR PLANK	
		ROAD, OFF-RAMP TO MARKET ROAD, ON-RAMP, ONLY OFF LONG THIS SECTION OF THE ROUTE IS NOT PERMITTED.	LOADIN	IG OF PASSENGERS IS PERMITTED. THE LOADING OF	
12.2	22065P22065F10	0052033 - MPUMALANGA – CAMPERDOWN.			
		/I MPUMALANGA. 3, P418, CHURCH STREET, VR PLANK SQUARE TO CAMPERI	DOWN T	AXI RANK – ADJACENT TO CAMPERDOWN STATION (KPC 0021).	
		OM CAMPERDOWN TAXI RANK – ADJACENT TO CAMPERDO' NK SQUARE, SHEPSTONE, BISHOP, P418, N3, P385 TO MPUN			
12.3	22065P22065Q00	0052034 - MPUMALANGA TAXI RANK TO CATO RIDGE AND A	BBATOI	R.	
	3, TURN LEFT P4	423 / EDDY HAGAN, DRIVE INTO CATO RIDGE ABBATTOIR TA		TURN RIGHT 74095 STREET, TURN LEFT P385 BECOMING R103/P1-	
12.4	22065P22065P00	0052035 - MPUMALANGA TAXI RANK TO UMLAAS ROAD.			
	P385, TURN LEF			IURN LEFT 2011 STREET, TURN RIGHT 74095 STREET, TURN LEFT	
	MEYIWA MAIN R			DGE OFF-RAMP – JOIN R103, TURN RIGHT GEORGEDALE ROAD, TOWNSHIP (ALL SECTIONS INCLUDING EMALANGENI).	
12.5	22065P2202EN1	0052039 - MPUMALANGA TAXI RANK TO ESTCOURT.			
		/ MPUMALANGA TAXI RANK, TURN RIGHT TO MEYIWA MAIN ET, ALEXANDRA STREET TO ESTCOURT TAXI RANK.	ROAD, (GEORGEDALE ROAD, JOIN R103,N3, OFF RAMP ESTCOURT,	
	OUTBOUND: FROM ESTCOURT TAXI RANK – ALEXANDRA STREET – HARDING STREET TO R103, JOIN N3 DURBAN, MPUMALANGA, INCHANGA, CATO RIDGE, OFF RANK JOIN R103, TURN RIGHT GEORGEDALE ROAD – MEYIWA MAIN ROAD TO MPUMALANGA TOWNSHIP (ALL SECTIONS AND EMALANGENI).				
12.6	22065P22019O10	0052040 - MPUMALANGA TAXI RANK TO MATATIELE.			
	PIETERMARITZE	/I MPUMALANGA TAXI RANK, TURN RIGHT TO MEYIWA ROAD BURG, AND TURN OFF TO R56 UMLAAS ROAD. ND, IXOPO, UMZIMKHULU, KOSTAD TO OFFLOAD MATATIEL	, -		
	ROUTE: UMLAAS	OM MATATIELE TAXI RANK, STATION ROAD, MARKET ROAD, S ROAD, CAMPERDOWN, CATO RIDGE GEORGEDALE TO MP			
12.7	22065P22065P00	0052043 - MPUMALANGA TO HAMMERSDALE			
	FROM (ORIGIN): MPUMALANGA TAXI RANK ON MEYIWA MAIN ROAD, TURN LEFT 2011 STREET, TURN RIGHT 74095 STREET, TURN RIGHT P385, RIGHT TURN KELY ROAD, TURN LEFT ANDERSON ROAD ELANGENI INDUSTRIES AND RETURN BACK ON THE SAME ROUTE TO ALL UNITS WITHIN MPUMALANGA (INCLUDING EMALANGENI)				

		transport Department: Transport Province of KwaZulu-Natal	GAZETTE LGKZNG28-2021-NOV REGION: ALL
12.8	22065P2206RK0	0052046 - MPUMALANGA TAXI RANK TO PINETOW	N
	N3, LEFT M13, P	ASS EVERTON, MAYTIME STORES, KLOOF, LEFT	N LEFT 2011 STREET, TURN RIGHT 74095 STREET, TURN RIGHT P385, TURN RIGHT TURN OLD MAIN ROAD, RIGHT ANDERSON ROAD, LEFT TURN STANFIELD LANE, SAME ROUTE TO ALL UNITS WITHIN MPUMALANGA.
12.9	22065K2206R40	0052047 - MPUMALANGA TO WESTMEAD.	
	FROM MPUMALANGA TAXI RANK ON MEYIWA MAIN ROAD, TURN LEFT 2011 STREET, TURN RIGHT 74095 STREET, TURN RIGHT P385, TURN RIGHT N3, PASS MARIANHILL TOLL PLAZA, LEFT RICHMOND ROAD, LEFT WESTMEAD ROAD, LEFT ALEXANDER ROAD, RIGHT TRAFFORD ROAD, LEFT RICHMOND ROAD, LEFT SWANFIELD ROAD, LEFT INTO TAXI HOLDING ON COMMERCIAL ROAD AND RETURN BACK ON THE SAME ROUTE TO ALL UNITS WITHIN MPUMALANGA		
12.10	22065K2206LS00	0052048 - MPUMALANGA TAXI RANK TO DURBAN.	
	PASS MARRIAN	HILL TOLL PLAZA, OR N3, LEFT M13, LEFT OLD MA ORTH, RIGHT INTO BEREA ROAD, INTO WEST ST	LEFT 2011 STREET, TURN RIGHT 74095 STREET, TURN RIGHT P385, TURN RIGHT N3, IN ROAD PINETOWN, RIGHT STAPLETON ROAD, LEFT M13, LEFT N3, TURN LEFT INTO REET, LEFT TURN RUSSELL STREET AND RANK AT THE INTERSECTION OF RUSSELL
	ALTERNATIVE R	ROUTE.	
	TURN SMITH ST	REET, RIGHT TURN RUSSELL STREET AND PROC	STREET, TURN RIGHT INTO GREY STREET, BECOMING BROAD STREET, RIGHT EED TO RANK AS ABOVE, RETURN TRIP – FROM RANK AT THE INTERSECTION OF ARDS ON THE SAME ROUTE AS THE FORWARD TRIP.
12.11	22065K22065K00	0052050 - CHARTER SERVICE.	
	FROM MPUMAL	ANGA TAXI RANK TO POINT WITHIN THE PROVINC	E OF KZN ONLY.NO PICKING UP OR SETTING DOWN OF PASSENGERS EN ROUTE.


2		transport Department: Transport Province of KwaZulu-Natal		GAZETTE LGKZNG28-2021-NOV REGION: ALL
1)	Application Nur	nber: APP0134031	2)	Gazette Number: LGKZNG28-2021-NOV
3)	Applicant: DN V ID NO. 6906110 Association: MI		4)	Applicant Address: 77406 PHUMEKHAYA ROAD BHOBHONONO AREA CATORIDGE 3680
5)	Existing Licenc ID NO. 63080356	e Holder: CM WANDA 336080	6)	Existing Licence Holder Address: P.O.BOX 476 CATO-RIDGE KWAZULU-NATAL 3680
7)	Type of applicat	ion: DECEASED TRANSFER	8)	Operating Licence Number: LGKZN1503000142
9)	Vehicle Type: N	INIBUS	10)	1 X 15 (SEATED) + 0 (STANDING)
11)	Region: DURBA	NWEST		
12.1	2.1 2206RK2206RK00050297 - NO 9 TAXI RANK TO PINETOWN. FROM TAXI RANK ON D1002, TURN RIGHT D1002 BECOMING D1004, TURN LEFT R103 PASS BOTHAS HILL, HILLCREST, TURN LEFT M13, PASS GILLITS, MAYTIME STORES, FIELDS HILL, TURN LEFT OLD MAIN ROAD, TURN RIGHT ANDERSON ROAD, TURN LEFT STANFIELD LANE TURN HILL STREET TAXI RANK AND RETURN TO NO. 9 ON THE SAME ROUTE.			
12.2	FROM TAXI RAN PROCEED ON E		5, TURN RIGH	HAGEN DRIVE, TURN AROUND AT CATO RIDGE ABATTOIR, T P385, TURN LEFT N3, TURN LEFT OLD MAIN ROAD, TURN RIGHT NNK AND RETURN TO NO. 9 ON THE SAME ROUTE.

		transport Department: Transport Province of KwaZulu-Natal		GAZETTE LGKZNG28-2021-NOV REGION: ALL
1)	Application Nur	nber: APP0134034	2)	Gazette Number: LGKZNG28-2021-NOV
3)	Applicant: D.N \ ID NO. 69061105 Association: ML		4)	Applicant Address: P.O BOX 77 KHETHEZWENHLE STORE CATO RIDGE 3680
5)	Existing Licence ID NO. 63080358	e Holder: CM WANDA 336080	6)	Existing Licence Holder Address: P.O.BOX 476 CATO-RIDGE KWAZULU-NATAL 3680
7)	Type of applicat	ion: DECEASED TRANSFER	8)	Operating Licence Number: LGKZN1503001281
9)	Vehicle Type: M	INIBUS	10)	1 X 12 (SEATED) + 0 (STANDING)
11)	Region: DURBA	N WEST		
12.1	2.1 2206RK2206RK00050297 - NO 9 TAXI RANK TO PINETOWN. FROM TAXI RANK ON D1002, TURN RIGHT D1002 BECOMING D1004, TURN LEFT R103 PASS BOTHAS HILL, HILLCREST, TURN LEFT M13, PASS GILLITS, MAYTIME STORES, FIELDS HILL, TURN LEFT OLD MAIN ROAD, TURN RIGHT ANDERSON ROAD, TURN LEFT STANFIELD LANE TURN HILL STREET TAXI RANK AND RETURN TO NO. 9 ON THE SAME ROUTE.			
12.2				T P385, TURN LEFT N3, TURN LEFT OLD MAIN ROAD, TURN RIGHT

		transport Department: Transport Province of KwaZulu-Natal		GAZETTE LGKZNG28-2021-NOV REGION: ALL
1)	Application Nur	nber: APP0134035	2)	Gazette Number: LGKZNG28-2021-NOV
3)	Applicant: D.N \ ID NO. 69061105 Association: ML		4)	Applicant Address: P.O BOX 77, KHETHEZINHLE STORE CATORIDGE 3680
5)	Existing Licence ID NO. 63080358	e Holder: CM WANDA 336080	6)	Existing Licence Holder Address: P.O.BOX 476 CATO-RIDGE KWAZULU-NATAL 3680
7)	Type of applicat	tion: DECEASED TRANSFER	8)	Operating Licence Number: LGKZN1503002133
9)	Vehicle Type: M	INIBUS	10)	1 X 13 (SEATED) + 0 (STANDING)
11)	Region: DURBA	N WEST		
12.1	FROM TAXI RAN MAYTIME STOR	ES, FIELDS HILL, TURN LEFT OLD MAIN ROAD, TURN		3 PASS BOTHAS HILL, HILLCREST, TURN LEFT M13, PASS GILLITS, SON ROAD, TURN LEFT STANFIELD LANE TURN HILL STREET TAXI
12.2	RANK AND RETURN TO NO. 9 ON THE SAME ROUTE. 2 RANK AND RETURN TO NO. 9 ON THE SAME ROUTE. 2 RECOMPTING TO TAXI RANK TO PINETOWN FROM TAXI RANK ON D1002, TURN LEFT D1002, TURN LEFT P423, TURN LEFT EDDY HAGEN DRIVE, TURN AROUND AT CATO RIDGE ABATTOIR, PROCEED ON EDDY HAGEN DRIVE, TURN AROUND AT CATO RIDGE ABATTOIR, PROCEED ON EDDY HAGEN DRIVE, TURN LEFT P1-3 TURN RIGHT P245, TURN RIGHT P385, TURN LEFT N3, TURN LEFT OLD MAIN ROAD, TURN RIGHT ANDERSON ROAD, TURN LEFT STANFIELD LANE, TURN RIGHT HILL STREET TAXI RANK AND RETURN TO NO. 9 ON THE SAME ROUTE.			

		transport Department: Transport Province of KwaZulu-Natal		GAZETTE LGKZNG28-2021-NOV REGION: ALL
1)	Application Nur	nber: APP0134036	2)	Gazette Number: LGKZNG28-2021-NOV
3)	Applicant: D.N \ ID NO. 69061105 Association: ML		4)	Applicant Address: P.O BOX 77 KHETHEZINHLE STORE CATORIDGE 3680
5)	Existing Licence ID NO. 63080358	e Holder: CM WANDA 336080	6)	Existing Licence Holder Address: P.O.BOX 476 CATO-RIDGE KWAZULU-NATAL 3680
7)	Type of applicat	tion: DECEASED TRANSFER	8)	Operating Licence Number: LGKZN1503000146
9)	Vehicle Type: M	INIBUS	10)	1 X 15 (SEATED) + 0 (STANDING)
11)	Region: DURBA	N WEST		
12.1	2.1 2206RK2206RK00050297 - NO 9 TAXI RANK TO PINETOWN. FROM TAXI RANK ON D1002, TURN RIGHT D1002 BECOMING D1004, TURN LEFT R103 PASS BOTHAS HILL, HILLCREST, TURN LEFT M13, PASS GILLITS MAYTIME STORES, FIELDS HILL, TURN LEFT OLD MAIN ROAD, TURN RIGHT ANDERSON ROAD, TURN LEFT STANFIELD LANE TURN HILL STREET TAXI RANK AND RETURN TO NO. 9 ON THE SAME ROUTE.			
12.2				T P385, TURN LEFT N3, TURN LEFT OLD MAIN ROAD, TURN RIGHT

		transport Department: Transport Province of KwaZulu-Natal		GAZETTE LGKZNG28-2021-NOV REGION: ALL
1)	Application Nu	mber: APP0134038	2)	Gazette Number: LGKZNG28-2021-NOV
3)	Applicant: TB M ID NO. 7105295 Association: MI		4)	Applicant Address: A 1506 SHABALALA RD HAMMARSDALE 3700
5)	Existing Licenc ID NO. 4205125	e Holder: BI MAJOLA 517087	6)	Existing Licence Holder Address: PO BOX 597 HAMMARSDALE 3699 3699
7)	Type of applica LICENCE	tion: DECEASED TRANSFER AND NEW OPERATING	8)	Operating Licence Number: LGKZN1503001013
9)	Vehicle Type: N	IINIBUS	10)	1 X 15 (SEATED) + 0 (STANDING)
11)	Region: DURBA	AN WEST		
12.1	22065P22065Q00052034 - MPUMALANGA TAXI RANK TO CATO RIDGE AND ABBATOIR.			
		ANGA TAXI RANK – MEYIWA MAIN ROAD, TURN LEFT 2011 S 423 / EDDY HAGAN, DRIVE INTO CATO RIDGE ABBATTOIR TA		TURN RIGHT 74095 STREET, TURN LEFT P385 BECOMING R103/P1- K AND RETURN BACK ON THE SAME ROUTE.
12.2	22065P22065F1	0052033 - MPUMALANGA – CAMPERDOWN.		
		M MPUMALANGA. I3, P418, CHURCH STREET, VR PLANK SQUARE TO CAMPERI	DOWN T	AXI RANK – ADJACENT TO CAMPERDOWN STATION (KPC 0021).
	OUTBOUND: FROM CAMPERDOWN TAXI RANK – ADJACENT TO CAMPERDOWN STATION (KPC0021) ROUTE: VR PLANK SQUARE, SHEPSTONE, BISHOP, P418, N3, P385 TO MPUMALANGA.			
12.3	22065P22065P0	0052035 - MPUMALANGA TAXI RANK TO UMLAAS ROAD.		
	P385, TURN LEF			TURN LEFT 2011 STREET, TURN RIGHT 74095 STREET, TURN LEFT
	MEYIWA MAIN F			DGE OFF-RAMP – JOIN R103, TURN RIGHT GEORGEDALE ROAD,
12.4		0052039 - MPUMALANGA TAXI RANK TO ESTCOURT.		······································
		M MPUMALANGA TAXI RANK, TURN RIGHT TO MEYIWA MAIN ET, ALEXANDRA STREET TO ESTCOURT TAXI RANK.	ROAD,	GEORGEDALE ROAD, JOIN R103,N3, OFF RAMP ESTCOURT,
		OM ESTCOURT TAXI RANK – ALEXANDRA STREET – HARDIN NK JOIN R103, TURN RIGHT GEORGEDALE ROAD – MEYIWA		EET TO R103, JOIN N3 DURBAN, MPUMALANGA, INCHANGA, CATO ROAD TO MPUMALANGA TOWNSHIP (ALL SECTIONS AND
12.5	22065P22019O1	0052040 - MPUMALANGA TAXI RANK TO MATATIELE.		
	PIETERMARITZ	M MPUMALANGA TAXI RANK, TURN RIGHT TO MEYIWA ROAE BURG, AND TURN OFF TO R56 UMLAAS ROAD. OND, IXOPO, UMZIMKHULU, KOSTAD TO OFFLOAD MATATIEI		
		OM MATATIELE TAXI RANK, STATION ROAD, MARKET ROAD, S ROAD, CAMPERDOWN, CATO RIDGE GEORGEDALE TO MI		
12.6	22065K2206R40	0052047 - MPUMALANGA TO WESTMEAD.		
	PASS MARIANH	IILL TOLL PLAZA, LEFT RICHMOND ROAD, LEFT WESTMEAD F	ROAD, L	T, TURN RIGHT 74095 STREET, TURN RIGHT P385, TURN RIGHT N3, EFT ALEXANDER ROAD, RIGHT TRAFFORD ROAD, LEFT RICHMOND AND RETURN BACK ON THE SAME ROUTE TO ALL UNITS WITHIN
12.7	22065K2206LS0	0052048 - MPUMALANGA TAXI RANK TO DURBAN.		
	PASS MARRIAN	IHILL TOLL PLAZA, OR N3, LEFT M13, LEFT OLD MAIN ROAD F IORTH, RIGHT INTO BEREA ROAD, INTO WEST STREET, LEFT	PINETON	T, TURN RIGHT 74095 STREET, TURN RIGHT P385, TURN RIGHT N3, VN, RIGHT STAPLETON ROAD, LEFT M13, LEFT N3, TURN LEFT INTO RUSSELL STREET AND RANK AT THE INTERSECTION OF RUSSELL
	ALTERNATIVE F	ROUTE.		
	FROM BEREA R TURN SMITH ST	OAD NORTH, INTO OLD DUTCH ROAD, INTO ALICE STREET,	ANK AS	IGHT INTO GREY STREET, BECOMING BROAD STREET, RIGHT ABOVE, RETURN TRIP – FROM RANK AT THE INTERSECTION OF IE ROUTE AS THE FORWARD TRIP.



		transport Department: Transport Province of KwaZulu-Natal		GAZETTE LGKZNG28-2021-NOV REGION: ALL
1)	Application Nun	nber: APP0134041	2)	Gazette Number: LGKZNG28-2021-NOV
3)	Applicant: TBS ID NO. 71052954 Association: MF		4)	Applicant Address: P O BOX 597 HAMMARSDALE
5)	Existing Licence ID NO. 40091903	e Holder: E MAJOLA 26089	6)	3700 Existing Licence Holder Address: P.O. BOX 597 HAMMERSDALE KWAZULU-NATAL KWA-ZULU NATAL 3700
7)	Type of applicat	ion: DECEASED TRANSFER	8)	Operating Licence Number: LKNKZN0113262
9)	Vehicle Type: N	OT AVAILABLE	10)	1 X 15 (SEATED) + 0 (STANDING)
11)	Region: DURBA	NWEST		
	 CHURCH, MASUKWANA (EAST), BOOM STREET TO BOOM / RETIEF TAXI TERMINAL (KPC0013). OUTBOUND: FROM BOOM / TAXI TERMINAL (KPC0013), BOOM STREET, MASUKWANA STREET (EAST), ECHO ROAD, ORTHMANN, N3, N3/P338 (UMLAAS ROAD), INTERCHANGE, N3, P385. ALTERNATIVE – INBOUND (A) P385, N3, P418, CHURCH STREET, VR PLANK SQUARE (CAMPERDOWN TAXI RANK KPX0021, VR PLANK SQUARE, SHEPSTONE, BISHOP, P418, N3 / P338 (UMLAAS ROAD) INTERCHANGE, N3, MARKET ROAD INTERCHANGE, N3, BHAMBATHA (GREYTOWN), CHURCH STREET, MASUKWANA (EAST), BOOM. (B) P385, N3, P418, CHURCH STREET, VR PLANK SQUARE (CAMPERDOWN TAXI RANK KPX 0021), VR PLANK SQUARE, SHEPSTONE, BISHOP, P418, N3 / P338 (UMLAAS ROAD) INTERCHANGE, N3, MARKET ROAD INTERCHANGE, N3, ARMITAGE, CHATTERTON, BOSHOFF, BOOM STREET, RETIEF STREET, PIETERMARITZ STREET, PINE STREET, BOOM STREET. ALTERNATIVE – OUTBOUND, (A) BOOM STREET, MASUKWANA (EAST), ECHO, ORTHMANN, N3, N3 / P338 (UMLAAS ROAD) INTERCHANGE, P418, CHURCH STREET, VR PLANK SQUARE, SHEPSTONE, BISHOP, P418, N3 / P338 (UMLAAS ROAD) INTERCHANGE, P418, CHURCH STREET, RETIEF STREET, PIETERMARITZ STREET, PINE STREET, BOOM STREET. ALTERNATIVE – OUTBOUND, (A) BOOM STREET, MASUKWANA (EAST), ECHO, ORTHMANN, N3, N3 / P338 (UMLAAS ROAD) INTERCHANGE, P418, CHURCH STREET, VR PLANK SQUARE, SHEPSTONE, BISHOP, P418, N3, P385. RESTRICTIONS: ALONG MARKET ROAD, OFF-RAMP TO MARKET ROAD, ON-RAMP, ONLY OFFLOADING OF PASSENGERS IS PERMITTED. THE LOADING OF 			
12.2	INBOUND: FROM ROUTE: P385, N OUTBOUND: FR	052033 - MPUMALANGA – CAMPERDOWN. 1 MPUMALANGA. 3, P418, CHURCH STREET, VR PLANK SQUARE TO CAMPE DM CAMPERDOWN TAXI RANK – ADJACENT TO CAMPERE VK SQUARE, SHEPSTONE, BISHOP, P418, N3, P385 TO MP	OWN STA	
12.3		0052050 - CHARTER SERVICE.		
	FROM MPUMAL	ANGA TAXI RANK TO POINT WITHIN THE PROVINCE OF KZ	N ONLY.N	O PICKING UP OR SETTING DOWN OF PASSENGERS EN ROUTE.

		transport Department: Transport Province of KwaZulu-Natal		GAZETTE LGKZNG28-2021-NOV REGION: ALL
1)	Application Num	iber: APP0134175	2)	Gazette Number: LGKZNG28-2021-NOV
3)	Applicant: TA KI ID NO. 57121604 Association: MF		4)	Applicant Address: P.O. BOX 497 CATO RIDGE 3680
5)	Existing Licence ID NO. NOT APP	9 Holder: NOT APPLICABLE LICABLE	6)	Existing Licence Holder Address: NOT APPLICABLE
7)	Type of applicat	ion: NEW OPERATING LICENCE	8)	Operating Licence Number: 1252528
, 9)	Vehicle Type: M	INIBUS TAXI	10)	1 X 9-16 (SEATED) + 0 (STANDING)
11)	Region: DURBA	N WEST		
12.1	MPUMALANGA T	AXI RANK TO EMALANGENI		
	SHEZI STREET, I TO P385. PICK A AND DROP, SIBI	PICK UP PASSENĠERS, RIGHŤ TO MEYIWA STREET, LEFT N DROP, RIGHT TO BUCK MAN BOULEVARD, PICK AND DR SI BECOMES MEYIWA ROAD, PICK AND DROP INTO MPUM	TO SHEZ OP, RIGH	ERS, RIGHT TO MEYIWA ROAD, PICK UP PASSENGERS, LEFT TO I MAIN ROAD, PICK AND DROP PASSENGERS, RIGHT TO 74085IGHT IT TO LUBEX ROAD, PICK AND DROP, RIGHT TO SIBISI ROAD, PICK TAXI RANK(KWAMCOYI).
12.2	FROM MPUMALA RIGHT TO MEYIN AND DROP PASS TO P385, PICK U RIGHT TO OLD N	VA ROAD, PICK AND DROP PASSENGERS, LEFT TO SHEZI SENGERS, LEFT TO SHEZI STREET, PICK AND DROP PASS P PASSENGERS, JOIN N3 (NO PICKING UP OF PASSENGEI	STREET, ENGERS, RS), LEFT	PASSENGERS, RIGHT TO MEYIWA ROAD, PICK UP PASSENGERS, PICK AND DROP PASSENGERS, RIGHT TO MEYIWA STREET, PICK RIGHT TO 74085 STREET, PICK AND DROP PASSENGERS, RIGHT TO M13, OFF-RAMP AND TURN LEFT KASSIER ROAD ROAD(M46), D INANDA ROAD, DROP OFF PASSENGERS, TURN RIGHT TO
12.3	MPUMALANGA T	AXI RANK TO MPUMALANGA MALL		
	SHEZI MAIN ROA	NGA TAXI RANK (KWAMCOYI), TO 3001 STREET, PICK UP AD, PICK UP PASSENGERS, RIGHT TO 74095 STREET, PICK IARSDALE MALL AND RETURN ON THE SAME ROUTE TO N	UP PASS	SERS, RIGHT TO MEYIWA ROAD, PICK UP PASSENGERS, LEFT TO SENGERS, RIGHT TO KUNENE STREET, PICK UP PASSENGERS, NGA TAXI RANK (KWAMCOYI)
12.4	MPUMALANGA T	AXI RANK TO MLABA VILLAGE		
	UP PASSENGER	S, RIGHT TO 74095 STREET, PICK AND DROP PASSENGER	S, CROS	SERS, RIGHT TO MEYIWA ROAD, PICK UP TO SHEZI STREET, PICK S P385 HEADING MLABA VILLAGE MAIN ROAD, PICK AND DROP TAXI RANK ON THE SAME ROUTE TO MPUMALANGA TAXI RANK
12.5	22065K2206LS00	052048 - MPUMALANGA TAXI RANK TO DURBAN.		
	PASS MARRIAN	HILL TOLL PLAZA, OR N3, LEFT M13, LEFT OLD MAIN ROAD ORTH, RIGHT INTO BEREA ROAD, INTO WEST STREET, LEF	PINETOV	T, TURN RIGHT 74095 STREET, TURN RIGHT P385, TURN RIGHT N3, VN, RIGHT STAPLETON ROAD, LEFT M13, LEFT N3, TURN LEFT INTO RUSSELL STREET AND RANK AT THE INTERSECTION OF RUSSELL
	ALTERNATIVE R	OUTE.		
	TURN SMITH ST		RANK AS	IGHT INTO GREY STREET, BECOMING BROAD STREET, RIGHT ABOVE, RETURN TRIP – FROM RANK AT THE INTERSECTION OF IE ROUTE AS THE FORWARD TRIP.
12.6	22065K2206R400	052047 - MPUMALANGA TO WESTMEAD.		
	PASS MARIANHI	LL TOLL PLAZA, LEFT RICHMOND ROAD, LEFT WESTMEAD	ROAD, L	T, TURN RIGHT 74095 STREET, TURN RIGHT P385, TURN RIGHT N3, EFT ALEXANDER ROAD, RIGHT TRAFFORD ROAD, LEFT RICHMOND AND RETURN BACK ON THE SAME ROUTE TO ALL UNITS WITHIN
12.7	22065P22065F10	052033 - MPUMALANGA – CAMPERDOWN.		
	INBOUND: FROM ROUTE: P385, N		RDOWN T	AXI RANK – ADJACENT TO CAMPERDOWN STATION (KPC 0021).
		DM CAMPERDOWN TAXI RANK – ADJACENT TO CAMPERD NK SQUARE, SHEPSTONE, BISHOP, P418, N3, P385 TO MPU		
12.8	22065P22065P00	052035 - MPUMALANGA TAXI RANK TO UMLAAS ROAD.		
	P385, TURN LEF			TURN LEFT 2011 STREET, TURN RIGHT 74095 STREET, TURN LEFT
			CATO RII	DGE OFF-RAMP – JOIN R103, TURN RIGHT GEORGEDALE ROAD,
	MEYIWA MAIN R ROUTE: CAMPER	OAD. RDOWN, CATO RIDGE, GEORGEDALE DESTINATION MPUN	/ALANGA	TOWNSHIP (ALL SECTIONS INCLUDING EMALANGENI).
12.9		052043 - MPUMALANGA TO HAMMERSDALE		. , ,
	TURN KELY ROA	MPUMALANGA TAXI RANK ON MEYIWA MAIN ROAD, TURN D, TURN LEFT ANDERSON ROAD ELANGENI INDUSTRIES NCLUDING EMALANGENI)	LEFT 20 ⁻ AND RET	11 STREET, TURN RIGHT 74095 STREET, TURN RIGHT P385, RIGHT URN BACK ON THE SAME ROUTE TO ALL UNITS WITHIN
12.10	22065P22065Q00	0052034 - MPUMALANGA TAXI RANK TO CATO RIDGE AND	ABBATOI	٦.
		NGA TAXI RANK – MEYIWA MAIN ROAD, TURN LEFT 2011 123 / EDDY HAGAN, DRIVE INTO CATO RIDGE ABBATTOIR 1		TURN RIGHT 74095 STREET, TURN LEFT P385 BECOMING R103/P1- K AND RETURN BACK ON THE SAME ROUTE



×.		ransport		CAZETTE
23		epartment:		GAZETTE
2		ransport		LGKZNG28-2021-NOV
		rovince of KwaZulu-Natal		REGION: ALL
1)	Application Numbe	r: APP0134080	2)	Gazette Number: LGKZNG28-2021-NOV
3)	Applicant: MR KHU		4)	Applicant Address:
	ID NO. 68082053730 Association: MOLW	187 JENI WYEBANK TAXI ASSOCIATION		461 - 7TH STREET CLERVNAVILLE PINETOWN KWA-ZULU NATAL 3602
5)	Existing Licence He ID NO. NOT APPLIC	older: NOT APPLICABLE ABLE	6)	Existing Licence Holder Address: NOT APPLICABLE
7)	Type of application	: NEW OPERATING LICENCE	8)	Operating Licence Number: NOTAVAILABLE
9)	Vehicle Type: MINIE		10)	1 X 12 (SEATED) + 0 (STANDING)
11)	Region: DURBAN W	/EST		
12.1	2206NE2206RK0004	7577 - HILLCREST TO PINETOWN.		
				T TO M13 AND TURN LEFT TO OLD MAIN ROAD AND THEN TURN
12.2		DN ROAD AND INTO ANDERSON ROAD TAXI RANK ANI 7579 - MOLWENI TO DURBAN.	DREIURN	TO HILLCREST TAXI RANK.
	FROM MOLWENI TA VALLEY AND PROCE	XI RANK TURN RIGHT TO INANDA ROAD, LEFT OLD M	ORTH, INT	THEN TURN LEFT INTO M13 AND LEFT INTO N3 AT PARADISE O OLD DUTCH ROAD, TURN RIGHT INTO MARKET ROAD, RIGHT ROCEED INTO THE ALLOCATED TAXI RANK.
	RETURN.			
				EFT INTO WEST STREET, LEFT INTO RUSSEL STREET AND TAXI RANK ALONG THE SAME ROUTE IN THE OPPOSITE
12.3	2206O52206NE0004	7574 - CHARTER SERVICE.		
	FROM MOLWENI TA	XI RANK TO POINT WITHIN THE PROVINCE OF KZN OF	NLY,NO PIC	KING UP OR SETTING OF PASSENGERS AT EN ROUTE.
12.4	2206O52206OY0004	7572 - MOLWENI TO HILLCREST.		
		XI RANK TURN RIGHT TO INANDA ROAD AND TURN LE ICK AT ASHLEY DRIVE TO HILLCREST TAXI RANK AND		AIN ROAD (R103) PROCEED TO A TAXI STOP NEAR BUS TOYOTA TO MOLWENI BY THE SAME ROUTE.
12.5	2206O52206OY0004	7578 - MOLWENI TO KLOOF.		
	FROM MOLWENI TA KRANSKLOOF NATU SHOPPING CENTRE	IRE RESERVE PROCEED ON KLOOF FALLS ROAD INT	EFT TO LIN O CHURCH	K ROAD AND TURN RIGHT INTO BRIDLE ROAD AND PROCEED PAST I ROAD TURN RIGHT INTO OLD MAIN ROAD INTO VILLAGE
12.6	2206O52206PE00047	7575 - MOLWENI TO WATERFALL.		
				IK RD AND THEN TURN RIGHT TO ROCK ROAD AND THEN TURN CK TO MOLWENI TAXI RANK ALONG THE SAME ROUTE.
12.7	2206OZ21004R00049	9197 - WYEBANK TO DURBAN.		
	AVENUE, TURN RIGH TOWARDS DURBAN AVENUE, RIGHT INTO RETURN ALONG WA	IT INTO SHEPSTONE ROAD, TURN LEFT INTO OLD MA ,LEFT INTO BEREA ROAD NORTH, PROCEED TO JOIN O LANCERS LANE, RIGHT INTO WILLS ROAD AND RANI	IN ROAD,T OLD DUTC K AT WILLS REET,LEFT	INTO RUSSEL STREET AND PROCEED DIRECTLY INTO WESTERN
12.8	2206OZ2206PA0004	7581 - WYEBANK TO NEW GERMANY - PINETOWN AND	RETURN.	
	INTO WYEBANK RO, INTO SHEPSTONE F ROAD, RIGHT INTO OLD MAIN ROAD, RI INTO DEVON ROAD TURN AROUND ON ROAD TO REJOIN C ROAD, THEN PROCI	AD, AND TURN LEFT INTO GLAMIS ROAD, THEN CROS KOAD, RIGHT INTO BLASE ROAD AND TURN RIGHT INT LENNER ROAD, LEFT INTO FALCON ROAD, RIGHT INT GHT INTO ESCOM ROAD, LEFT INTO SUFFERT STREE RIGHT INTO OPPENHEIMER STREET, RIGHT INTO BE' HENWOOD ROAD TO REJOIN CHERRY ROAD, LEFT IN ROMPTON STREET ALONG CROMPTON STREET, RIG	IS INTO SA TO CHELSE O OTTO V(T, RIGHT I VISS ROAD TO CHERF HT INTO S(CRESCENT THEN TURN RIGHT INTO HILLTOP ROAD, TURN RIGHT NDER ROAD AND TURN LEFT INTO CONVENTRY AVENUE AND LEFT A AVENUE AND LEFT INTO ESCOM ROAD, LEFT VALLEY VIEW DLEK ROAD, THEN PROCEED ON STAPLETON ROAD, RIGHT INTO NTO MASON STREET, RIGHT INTO OPPENHEIMER STREET, LEFT O, LEFT INTO CHERRY ROAD, LEFT INTO HENWOOD ROAD AND IY ROAD, LEFT INTO CROMPTON STREET, RIGHT INTO HALIFAX COTT ROAD, LEFT INTO MANORS ROAD, LEFT INTO GLENUGIE ANDERSON ROAD AND RANK AT ANDERSON ROAD TAXI RANK AND
12.9	2206OZ2206R400049	9196 - WYEBANK AND WESTMEAD.		
	RIGHT INTO WYEBA ROAD, HILLCLIMB R ROAD, TURN LEFT I TURN RIGHT INTO A	NK ROAD, PROCEED TO PIONEER ROAD, TURN LEFT OAD INTO GOODWOOD ROAD, PROCEED TO P.M.C. G NTO SUKUZA ROAD, TURN RIGHT INTO KYLAMI ROAD	INTO M13 ROUP AND , TURN LE ID TURN LI	BABA ROAD AND TURN BACK BY THE SAME ROAD AND TURN AND RIGHT INTO RICHMOND ROAD, TURN RIGHT TO TRAFFORD D RETURN BY THE SAME ROUTE AND TURN RIGHT INTO HILLCLIMB FT INTO CIRCUIT ROAD AND TURN LEFT INTO MALCOLM ROAD, EFT INTO RICHMOND ROAD, CROSS INTO OLD MAIN ROAD AND RN TO WYEBANK ALONG THE SAME ROUTE.

and the

		transport Department: Transport Province of KwaZulu-Natal	GAZETTE LGKZNG28-2021-NOV REGION: ALL
12.10	2206OZ2206RK0	0047582 - WYEBANK TO PINETOWN.	
	AND TURN RIGH RIGHT INTO WYI ROAD RIGHT ME PIRRIE CRESCE STREET, TURN R ROAD INTO AND 8.2 FROM WYBA AND LEFT INTO BOSSE STREET, INTO BEARE DR AND LEFT INTO 8.3 FROM WYBA WYBANK ROAD, PROCEED INTO ROAD, LEFT INTO ROAD, LEFT INTO	ANK TAXI RANK TURN LEFT TO CIRCLE DRIVE, PROCEED AND TURN RIGHT TO ORCHID IT INTO ALMOND AVENUE AND RIGHT INTO ALOE AVENUE AND LEFT INTO CHERRY ROJ EBANK ROAD AND TURN RIGHT INTO THUTHUKA DRIVE AND LEFT INTO CHERRY ROJ ONI CRESCENT, LEFT UMUNGA ROAD, RIGHT WYBANK ROAD THEN TURN LEFT INTO C NT AND RIGHT INTO GLAMIS ROAD THEN TURN RIGHT INTO BOSSE STREET AND RIGHT INTO GOMPBELL ROAD WHICH BECOMES GLENUGIE ROAD AND TURN RIGHT INTO GROND TAXI RANK AND RETURN BY THE SAME ROUTE TO WYBANK TAXI RANK. NK TAXI RANK TURN LEFT INTO UMUNGA ROAD, THEN TURN RIGHT INTO UMDONI CRES WYBANK ROAD AND RIGHT INTO THUTHUKA DRIVE AND LEFT INTO WYBANK ROAD, THE RIGHT INTO SOLOHMER ROAD THEN CRESS INTO HIGH SREET AND RIGHT INTO MONORS WYBANK ROAD AND RIGHT INTO THUTHUKA DRIVE AND LEFT INTO WYBANK ROAD, THE RIGHT INTO SOLOHMER ROAD THEN CROSS INTO HIGH SREET AND RIGHT INTO KINGS ROAD DATAXI RANK AND RETURN BY THE SAME ROUTE TO WYBANK ROAD, THE RIGHT INTO SOLOHMER ROAD THEN CROSS INTO HIGH SREET AND RIGHT INTO KINGS ROAD DATAXI RANK AND RETURN BY THE SAME ROUTE TO WYBANK ROAD DAD TAXI RANK AND RETURN BY THE SAME ROUTE TO WYBANK TAXI RANK. NK TAXI RANK AND RETURN BY THE SAME ROUTE TO WYBANK TAXI RANK. NK TAXI RANK TURN RIGHT INTO GLENUGIE ROAD AND TURN RIGHT INTO KINGS ROAD DATAXI RANK TURN RIGHT INTO DAHLIA DRIVE RIGHT INTO ZAMOKUHLE ROAD AND TURN I KLOOFLANDS ROAD AND LEFT INTO BUCKINGHAM ROAD AND LEFT INTO EMOLWENI R D DOUGLAS ROAD AND LEFT INTO BUCKINGHAM ROAD AND LEFT INTO EMOLWENI R D DOUGLAS ROAD AND LEFT INTO BUCKINGHAM ROAD AND LEFT INTO MANDRS D DOUGLAS ROAD AND LEFT INTO BUCKINGHAM ROAD AND LEFT INTO MONGWENI D COUGLAS ROAD AND LEFT INTO BUCKINGHAM ROAD AND LEFT INTO MONGHAN D COUGLAS ROAD AND LEFT INTO BUCKINGHAM ROAD AND LEFT INTO MONGWENI D DOUGLAS ROAD AND LEFT INTO BUCKINGHAM ROAD AND LEFT INTO MONGWENI D COUGLAS ROAD AND LEFT INTO BUCKINGHAM ROAD AND LEFT INTO MADRES D COUGLAS ROAD AND LEFT INTO BUCKINGHAM ROAD AND LEFT ROAD LEFT ROAD AND TICH ROAD-PROCEED TO WILLINGON AVENUE TURN RIGHT INTO PIONEER ROAD AND RICHT INTO MAP	AD, AND TURN RIGHT INTO CIRCLE DRIVE AND D, RIGHT INTO UMUNGA ROAD,LEFT UMUNGA SLAMIS ROAD AND TURN RIGHT INTO GORDON T INTO BOHMER ROAD CROSS INTO HIGH O KINGS ROAD AND LEFT INTO ANDERSON SCENT AND TURN LEFT INTO UMUNGA ROAD EN LEFT INTO GLAMIS ROAD,TURN RIGHT INTO S ROAD AND RIGHT INTO DOORE ROAD,LEFT TO TYRONE SPY,RIGHT INTO PADFIELD ROAD LD AND LEFT INTO ANDERSON ROAD INTO URN RIGHT INTO ROCK AND TURN RIGHT INTO LEFT INTO EDWIN SWALES ROAD AND OAD AND RIGHT INTO DAN PIENAAR ELE ROAD, AND RIGHT INTO DAN PIENAAR
	INTO VILLAGE R	OAD LEFT INTO M13 AND TURN LEFT INTO OLD MAIN ROAD AND RIGHT INTO ANDERSC SAME ROUTE TO WYBANK TAXI RANK.	
12.11	2206RK2206R400	0047571 - MOLWENI TO WESTMEAD.	
		I TAXI RANK TURN RIGHT TO INANDA RD. TURN LEFT OLD MAIN ROAD AND TURN LEFT ORD ROAD LEFT TO ALEXANDER ROAD, LEFT ALEXANDER ROAD AND RETURN BY THE	
12.12	2206RK2206RK0	0047568 - MOLWENI TO PINETOWN	
		I TAXI RANK TURN RIGHT TO INANDA ROAD AND PROCEED PASS WATERFALL TO HILLC 13 PROCEED AND TURN LEFT INTO OLD MAIN ROAD AND TURN RIGHT TO ANDERSON F LWENI.	
12.13	2206RK2206RK0	0047569 - MOLWENI TO NEW GERMANY	
	MAIN ROAD IN P	I TAXI RANK TURN RIGHT TO INANDA ROAD PROCEED TURN LEFT OLD MAIN RD. AND T INETOWN AND TURN LEFT TO GLENUGIE RD. AND THEN TURN RIGHT TO LAUTH ROAD SHEPSTONE RD. TO NEW GERMANY AND TURN AROUND AND RETURN BY THE SAME RU	AND TURN LEFT TO CROMPTON STREET AND

	transport Department: Transport Province of KwaZulu-Natal		GAZETTE LGKZNG28-2021-NOV REGION: ALL
1)	Application Number: APP0134108	2)	Gazette Number: LGKZNG28-2021-NOV
3)	Applicant: BM GUMEDE ID NO. 7611290632089 Association: MPUMALANGA AND DISTRICT TAXI ASSOCIATION	4)	Applicant Address: E1527 WOODYGLEN HAMMERSDALE 3699
5)	Existing Licence Holder: NOT APPLICABLE ID NO. NOT APPLICABLE	6)	Existing Licence Holder Address: NOT APPLICABLE
7)	Type of application: NEW OPERATING LICENCE	8)	Operating Licence Number: NOTAVAILABLE
9)	Vehicle Type: MINIBUS	10)	1 X 15 (SEATED) + 0 (STANDING)
11)	Region: DURBAN WEST	-	
12.1	MPUMALANGA TAXI RANK TO EMALANGENI		
	FROM MPUMALANGA TAXI RANK (KWAMCOYI) TO 3001 STREET PICK UP SHEZI STREET, PICK UP PASSENGERS, RIGHT TO MEYIWA STREET, LEF TO P385. PICK AN DROP, RIGHT TO BUCK MAN BOULEVARD, PICK AND D AND DROP, SIBISI BECOMES MEYIWA ROAD, PICK AND DROP INTO MPUM	T TO SHEZ ROP, RIGH	I MAIN ROAD, PICK AND DROP PASSENGERS, RIGHT TO 74085IGHT T TO LUBEX ROAD, PICK AND DROP, RIGHT TO SIBISI ROAD, PICK
12.2	MPUMALANGA TAXI RANK TO HILLCREST		
	FROM MPUMALANGA TAXI RANK (KWAMCOYI), TO 3001 STREET, PICK AN RIGHT TO MEYIWA ROAD, PICK AND DROP PASSENGERS, LEFT TO SHEZ AND DROP PASSENGERS, LEFT TO SHEZI STREET, PICK AND DROP PASS TO P385, PICK UP PASSENGERS, JOIN N3 (NO PICKING UP OF PASSENGE RIGHT TO OLD MAIN ROAD, DROP OFF PASSENGERS ON OLD MAIN ROAD HILLCREST TAXI RANK AND RETURN ON THE SAME ROUTE.	ZI STREET, SENGERS, ERS), LEFT	PICK AND DROP PASSENGERS, RIGHT TO MEYIWA STREET, PICK RIGHT TO 74085 STREET, PICK AND DROP PASSENGERS, RIGHT TO M13, OFF-RAMP AND TURN LEFT KASSIER ROAD ROAD(M46),
12.3	MPUMALANGA TAXI RANK TO MPUMALANGA MALL		
	FROM MPUMALANGA TAXI RANK (KWAMCOYI), TO 3001 STREET, PICK UF SHEZI MAIN ROAD, PICK UP PASSENGERS, RIGHT TO 74095 STREET, PIC RIGHT TO HAMMARSDALE MALL AND RETURN ON THE SAME ROUTE TO	K UP PASS	SENGERS, RIGHT TO KUNENE STREET, PICK UP PASSENGERS,
12.4	MPUMALANGA TAXI RANK TO MLABA VILLAGE		
	FROM MPUMALANGA TAXI RANK (KWAMCOYI), TO 3001 STREET, PICK UF UP PASSENGERS, RIGHT TO 74095 STREET, PICK AND DROP PASSENGE PASSENGERS, RETURN BACK AT SINENZUZO PRIMARY SCHOOL TO MPU (KWAMCOYI).	RS, CROS	S P385 HEADING MLABA VILLAGE MAIN ROAD, PICK AND DROP
12.5	22065K22065K00052050 - CHARTER SERVICE.		
	FROM MPUMALANGA TAXI RANK TO POINT WITHIN THE PROVINCE OF KZ	ZN ONLY.N	O PICKING UP OR SETTING DOWN OF PASSENGERS EN ROUTE.
12.6	22065K2206LS00052048 - MPUMALANGA TAXI RANK TO DURBAN.		
	FROM MPUMALANGA TAXI RANK ON MEYIWA MAIN ROAD, TURN LEFT 20 PASS MARRIANHILL TOLL PLAZA, OR N3, LEFT M13, LEFT OLD MAIN ROAI BEREA ROAD NORTH, RIGHT INTO BEREA ROAD, INTO WEST STREET, LE STREET AND PINE STREET.	D PINETOV	VN, RIGHT STAPLETON ROAD, LEFT M13, LEFT N3, TURN LEFT INTO
	ALTERNATIVE ROUTE.		
	FROM BEREA ROAD NORTH, INTO OLD DUTCH ROAD, INTO ALICE STREE TURN SMITH STREET, RIGHT TURN RUSSELL STREET AND PROCEED TO PINE STREET, LEFT TURN INTO N3, FROM THE N3 DRIVE BACKWARDS O	RANK AS	ABOVE, RETURN TRIP – FROM RANK AT THE INTERSECTION OF
12.7	22065K2206R400052047 - MPUMALANGA TO WESTMEAD.		
	FROM MPUMALANGA TAXI RANK ON MEYIWA MAIN ROAD, TURN LEFT 20 PASS MARIANHILL TOLL PLAZA, LEFT RICHMOND ROAD, LEFT WESTMEA ROAD, LEFT SWANFIELD ROAD, LEFT INTO TAXI HOLDING ON COMMERC MPUMALANGA	D ROAD, L	EFT ALEXANDER ROAD, RIGHT TRAFFORD ROAD, LEFT RICHMOND
12.8	22065P22019O10052040 - MPUMALANGA TAXI RANK TO MATATIELE.		
	INBOUND: FROM MPUMALANGA TAXI RANK, TURN RIGHT TO MEYIWA RC PIETERMARITZBURG, AND TURN OFF TO R56 UMLAAS ROAD. ROUTE: RICHMOND, IXOPO, UMZIMKHULU, KOSTAD TO OFFLOAD MATAT		
	OUTBOUND: FROM MATATIELE TAXI RANK, STATION ROAD, MARKET RO/ ROUTE: UMLAAS ROAD, CAMPERDOWN, CATO RIDGE GEORGEDALE TO	AD, 56 TO I	JMLAAS ROAD
12.9	22065P2202EN10052039 - MPUMALANGA TAXI RANK TO ESTCOURT.		
	INBOUND: FROM MPUMALANGA TAXI RANK, TURN RIGHT TO MEYIWA MA HARDING STREET, ALEXANDRA STREET TO ESTCOURT TAXI RANK.	AIN ROAD,	GEORGEDALE ROAD, JOIN R103,N3, OFF RAMP ESTCOURT,
	OUTBOUND: FROM ESTCOURT TAXI RANK – ALEXANDRA STREET – HARI RIDGE, OFF RANK JOIN R103, TURN RIGHT GEORGEDALE ROAD – MEY EMALANGENI).		
12.10	22065P22065F10052033 - MPUMALANGA – CAMPERDOWN.		
	INBOUND: FROM MPUMALANGA. ROUTE: P385, N3, P418, CHURCH STREET, VR PLANK SQUARE TO CAMPE	ERDOWN T	AXI RANK – ADJACENT TO CAMPERDOWN STATION (KPC 0021).
	OUTBOUND: FROM CAMPERDOWN TAXI RANK – ADJACENT TO CAMPERT ROUTE: VR PLANK SQUARE, SHEPSTONE, BISHOP, P418, N3, P385 TO MF		

-

		transport Department:	GAZETTE LGKZNG28-2021-NOV
4		Transport Province of KwaZulu-Natal	REGION: ALL
12.11	22065P22065P00	0052035 - MPUMALANGA TAXI RANK TO UML	AAS ROAD.
	P385, TURN LEF		D MEYIWA MAIN ROAD, TURN LEFT 2011 STREET, TURN RIGHT 74095 STREET, TURN LEFT NATION UMLAAS ROAD.
	OUTBOUND: FRO MEYIWA MAIN R		/ INCHANGA / CATO RIDGE OFF-RAMP – JOIN R103, TURN RIGHT GEORGEDALE ROAD,
			NATION MPUMALANGA TOWNSHIP (ALL SECTIONS INCLUDING EMALANGENI).
12.12	22065P22065P00	0052043 - MPUMALANGA TO HAMMERSDALE	
	TURN KELY RÓA		N ROAD, TURN LEFT 2011 STREET, TURN RIGHT 74095 STREET, TURN RIGHT P385, RIGHT I INDUSTRIES AND RETURN BACK ON THE SAME ROUTE TO ALL UNITS WITHIN
12.13	22065P22065Q00	0052034 - MPUMALANGA TAXI RANK TO CAT	O RIDGE AND ABBATOIR.
			RN LEFT 2011 STREET, TURN RIGHT 74095 STREET, TURN LEFT P385 BECOMING R103/P1- E ABBATTOIR TAXI RANK AND RETURN BACK ON THE SAME ROUTE.
12.14	22065P22068T10	052032 - MPUMALANGA - PIETERMARITZBU	RG (VIA CHURCH STREET).
		I MPUMALANGA, P385, N3, N3/P338 (UMLAAS KWANA (EAST), BOOM STREET TO BOOM / F	S ROAD) INTERCHANGE, N3, MARKET ROAD INTERCHANGE, N3, BHAMBATHA (GREYTOWN), RETIEF TAXI TERMINAL (KPC0013).
		OM BOOM / TAXI TERMINAL (KPC0013), BOO HANGE, N3, P385.	M STREET, MASUKWANA STREET (EAST), ECHO ROAD, ORTHMANN, N3, N3/P338 (UMLAAS
	ALTERNATIVE -	INBOUND	
			AMPERDOWN TAXI RANK KPX0021, VR PLANK SQUARE, SHEPSTONE, BISHOP, P418, N3 / TERCHANGE, N3, BHAMBATHA (GREYTOWN), CHURCH STREET, MASUKWANA (EAST),
	(B) P385, N3, P41 P338 (UMLAAS R		AMPERDOWN TAXI RANK KPX 0021), VR PLANK SQUARE, SHEPSTONE, BISHOP, P418, N3 / ITERCHANGE, N3, ARMITAGE, CHATTERTON, BOSHOFF, BOOM STREET, RETIEF STREET,
	ALTERNATIVE -	OUTBOUND,	
		ET, MASUKWANA (EAST), ECHO, ORTHMANN STONE, BISHOP, P418, N3, P385.	I, N3, N3 / P338 (UMLAAS ROAD) INTERCHANGE, P418, CHURCH STREET, VR PLANK
		ROAD, OFF-RAMP TO MARKET ROAD, ON-F LONG THIS SECTION OF THE ROUTE IS NOT	AMP, ONLY OFFLOADING OF PASSENGERS IS PERMITTED. THE LOADING OF PERMITTED.
12.15	22065P2206RK00	0052046 - MPUMALANGA TAXI RANK TO PINE	TOWN.
	N3, LEFT M13, P	ASS EVERTON, MAYTIME STORES, KLOOF, I	, TURN LEFT 2011 STREET, TURN RIGHT 74095 STREET, TURN RIGHT P385, TURN RIGHT .EFT TURN OLD MAIN ROAD, RIGHT ANDERSON ROAD, LEFT TURN STANFIELD LANE, I THE SAME ROUTE TO ALL UNITS WITHIN MPUMALANGA.

1		transport		GAZETTE		
Q		Department:		LGKZNG28-2021-NOV		
4	ALL	Transport Province of KwaZulu-Natal		REGION: ALL		
1)	Application Nur	nber: APP0134066	2)	Gazette Number: LGKZNG28-2021-NOV		
3)	Applicant: SZ S ID NO. 4603045 Association: M		4)	Applicant Address: B 1293 NGUNEZI ROAD MPUMALANGA TOWNSHIP HAMMERSDALE KWAZULU NATAL		
5)	Existing Licenc ID NO. NOT APP	e Holder: NOT APPLICABLE PLICABLE	6)	3699 Existing Licence Holder Address: NOT APPLICABLE		
7)	Type of applica	tion: NEW OPERATING LICENCE	8)	Operating Licence Number: LGKZN1503001017		
9)	Vehicle Type: N	IINIBUS TAXI	10)	1 X 9-16 (SEATED) + 0 (STANDING)		
11)	Region: DURBA	N WEST				
12.1	22065P22065Q0	0052034 - MPUMALANGA TAXI RANK TO CATO RIDGE AND	ABBATOI	R.		
		ANGA TAXI RANK – MEYIWA MAIN ROAD, TURN LEFT 2011 423 / EDDY HAGAN, DRIVE INTO CATO RIDGE ABBATTOIR		TURN RIGHT 74095 STREET, TURN LEFT P385 BECOMING R103/P1- K AND RETURN BACK ON THE SAME ROUTE.		
12.2	22065P22065F1	0052033 - MPUMALANGA – CAMPERDOWN.				
	INBOUND: FROM MPUMALANGA. ROUTE: P385, N3, P418, CHURCH STREET, VR PLANK SQUARE TO CAMPERDOWN TAXI RANK – ADJACENT TO CAMPERDOWN STATION (KPC 0021).					
	OUTBOUND: FROM CAMPERDOWN TAXI RANK – ADJACENT TO CAMPERDOWN STATION (KPC0021) ROUTE: VR PLANK SQUARE, SHEPSTONE, BISHOP, P418, N3, P385 TO MPUMALANGA.					
12.3	22065P22065P0	22065P22065P00052035 - MPUMALANGA TAXI RANK TO UMLAAS ROAD.				
	INBOUND: FROM MPUMALANGA TAXI RANK, TURN RIGHT TO MEYIWA MAIN ROAD, TURN LEFT 2011 STREET, TURN RIGHT 74095 STREET, TURN LEFT P385, TURN LEFT R603. ROUTE: GEORGEDALE, CATO RIDGE, CAMPERDOWN DESTINATION UMLAAS ROAD.					
	OUTBOUND: FROM UMLAAS ROAD, R603, N3, MPUMALANGA / INCHANGA / CATO RIDGE OFF-RAMP – JOIN R103, TURN RIGHT GEORGEDALE ROAD, MEYIWA MAIN ROAD. ROUTE: CAMPERDOWN, CATO RIDGE, GEORGEDALE DESTINATION MPUMALANGA TOWNSHIP (ALL SECTIONS INCLUDING EMALANGENI).					
12.4		0052040 - MPUMALANGA TAXI RANK TO MATATIELE.	MALANGA	TOWNSHIP (ALL SECTIONS INCLUDING EMALANGENI).		
	INBOUND: FROM MPUMALANGA TAXI RANK, TURN RIGHT TO MEYIWA ROAD, TURN LEFT TO GEORGEDALE ROAD, JOIN R103, N3 TO					
	PIETERMARITZBURG, AND TURN OFF TO R56 UMLAAS ROAD. ROUTE: RICHMOND, IXOPO, UMZIMKHULU, KOSTAD TO OFFLOAD MATATIELE, MARKET STREET, STATION ROAD, INTO MATATIELE TAXI RANK.					
		BURG, AND TURN OFF TO R56 UMLAAS ROAD.	IELE, MAR	RET STREET, STATION ROAD, INTO MATATIELE TAXI RANK.		
	OUTBOUND: FR ROUTE: UMLAA	BURG, AND TURN OFF TO R56 UMLAAS ROAD.	AD, 56 TO	UMLAAS ROAD		
12.5	ROUTE: UMLAA	BURG, AND TURN OFF TO R56 UMLAAS ROAD. OND, IXOPO, UMZIMKHULU, KOSTAD TO OFFLOAD MATATI OM MATATIELE TAXI RANK, STATION ROAD, MARKET ROA	AD, 56 TO	UMLAAS ROAD		
12.5	ROUTE: UMLAA 22065K2206R40 FROM MPUMAL PASS MARIANH	3URG, AND TURN OFF TO R56 UMLAAS ROAD. OND, IXOPO, UMZIMKHULU, KOSTAD TO OFFLOAD MATATI OM MATATIELE TAXI RANK, STATION ROAD, MARKET ROA S ROAD, CAMPERDOWN, CATO RIDGE GEORGEDALE TO I 0052047 - MPUMALANGA TO WESTMEAD. ANGA TAXI RANK ON MEYIWA MAIN ROAD, TURN LEFT 201 ILL TOLL PLAZA, LEFT RICHMOND ROAD, LEFT WESTMEAT	AD, 56 TO MPUMALA 11 STREE D ROAD, L	UMLAAS ROAD		
-	ROUTE: UMLAA 22065K2206R40 FROM MPUMAL PASS MARIANH ROAD, LEFT SW MPUMALANGA	3URG, AND TURN OFF TO R56 UMLAAS ROAD. OND, IXOPO, UMZIMKHULU, KOSTAD TO OFFLOAD MATATI OM MATATIELE TAXI RANK, STATION ROAD, MARKET ROA S ROAD, CAMPERDOWN, CATO RIDGE GEORGEDALE TO I 0052047 - MPUMALANGA TO WESTMEAD. ANGA TAXI RANK ON MEYIWA MAIN ROAD, TURN LEFT 201 ILL TOLL PLAZA, LEFT RICHMOND ROAD, LEFT WESTMEAT	AD, 56 TO MPUMALA 11 STREE D ROAD, L	UMLAAS ROAD INGA TOWNSHIP AND EMALANGENI. T, TURN RIGHT 74095 STREET, TURN RIGHT P385, TURN RIGHT N3, LEFT ALEXANDER ROAD, RIGHT TRAFFORD ROAD, LEFT RICHMOND		
-	ROUTE: UMLAA 22065K2206R40 FROM MPUMAL PASS MARIANH ROAD, LEFT SW MPUMALANGA 22065K2206LS0 FROM MPUMAL PASS MARRIAN	3URG, AND TURN OFF TO R56 UMLAAS ROAD. OND, IXOPO, UMZIMKHULU, KOSTAD TO OFFLOAD MATATI OM MATATIELE TAXI RANK, STATION ROAD, MARKET ROA S ROAD, CAMPERDOWN, CATO RIDGE GEORGEDALE TO 1 00052047 - MPUMALANGA TO WESTMEAD. ANGA TAXI RANK ON MEYIWA MAIN ROAD, TURN LEFT 201 ILL TOLL PLAZA, LEFT RICHMOND ROAD, LEFT WESTMEAT (ANFIELD ROAD, LEFT INTO TAXI HOLDING ON COMMERCI 00052048 - MPUMALANGA TAXI RANK TO DURBAN. ANGA TAXI RANK ON MEYIWA MAIN ROAD, TURN LEFT 201 HILL TOLL PLAZA, OR N3, LEFT M13, LEFT OLD MAIN ROAD ORTH, RICHT INTO BEREA ROAD, INTO WEST STREET, LE	AD, 56 TO MPUMALA 11 STREE D ROAD, L IAL ROAD 11 STREE D PINETO	UMLAAS ROAD INGA TOWNSHIP AND EMALANGENI. T, TURN RIGHT 74095 STREET, TURN RIGHT P385, TURN RIGHT N3, LEFT ALEXANDER ROAD, RIGHT TRAFFORD ROAD, LEFT RICHMOND		
-	ROUTE: UMLAA 22065K2206R40 FROM MPUMAL PASS MARIANH ROAD, LEFT SW MPUMALANGA 22065K2206LS0 FROM MPUMAL PASS MARRIAN BEREA ROAD N	3URG, AND TURN OFF TO R56 UMLAAS ROAD. OND, IXOPO, UMZIMKHULU, KOSTAD TO OFFLOAD MATATI OM MATATIELE TAXI RANK, STATION ROAD, MARKET ROA S ROAD, CAMPERDOWN, CATO RIDGE GEORGEDALE TO I 0052047 - MPUMALANGA TO WESTMEAD. ANGA TAXI RANK ON MEYIWA MAIN ROAD, TURN LEFT 201 ILL TOLL PLAZA, LEFT RICHMOND ROAD, LEFT WESTMEAT (ANFIELD ROAD, LEFT INTO TAXI HOLDING ON COMMERCI 0052048 - MPUMALANGA TAXI RANK TO DURBAN. ANGA TAXI RANK ON MEYIWA MAIN ROAD, TURN LEFT 201 HILL TOLL PLAZA, OR N3, LEFT M13, LEFT OLD MAIN ROAD ORTH, RIGHT INTO BEREA ROAD, INTO WEST STREET, LE NE STREET.	AD, 56 TO MPUMALA 11 STREE D ROAD, L IAL ROAD 11 STREE D PINETO	UMLAAS ROAD INGA TOWNSHIP AND EMALANGENI. T, TURN RIGHT 74095 STREET, TURN RIGHT P385, TURN RIGHT N3, EFT ALEXANDER ROAD, RIGHT TRAFFORD ROAD, LEFT RICHMOND AND RETURN BACK ON THE SAME ROUTE TO ALL UNITS WITHIN T, TURN RIGHT 74095 STREET, TURN RIGHT P385, TURN RIGHT N3, WN, RIGHT STAPLETON ROAD, LEFT M13, LEFT N3, TURN LEFT INTO		
-	ROUTE: UMLAA 22065K2206R40 FROM MPUMAL PASS MARIANH ROAD, LEFT SW MPUMALANGA 22065K2206LS0 FROM MPUMAL PASS MARRIAN BEREA ROAD N STREET AND PI ALTERNATIVE F FROM BEREA R TURN SMITH ST	3URG, AND TURN OFF TO R56 UMLAAS ROAD. OND, IXOPO, UMZIMKHULU, KOSTAD TO OFFLOAD MATATI OM MATATIELE TAXI RANK, STATION ROAD, MARKET ROA S ROAD, CAMPERDOWN, CATO RIDGE GEORGEDALE TO I 00052047 - MPUMALANGA TO WESTMEAD. ANGA TAXI RANK ON MEYIWA MAIN ROAD, TURN LEFT 201 ILL TOLL PLAZA, LEFT RICHMOND ROAD, LEFT WESTMEAT (ANFIELD ROAD, LEFT INTO TAXI HOLDING ON COMMERCI 00052048 - MPUMALANGA TAXI RANK TO DURBAN. ANGA TAXI RANK ON MEYIWA MAIN ROAD, TURN LEFT 201 HILL TOLL PLAZA, OR N. LEFT M13, LEFT OLD MAIN ROAD CONSERVATION ON MEYIWA MAIN ROAD, TURN LEFT 201 HILL TOLL PLAZA, OR N. J. LEFT M13, LEFT OLD MAIN ROAD ORTH, RIGHT INTO BEREA ROAD, INTO WEST STREET, LE NE STREET. ROUTE. OAD NORTH, INTO OLD DUTCH ROAD, INTO ALICE STREET	AD, 56 TO MPUMALA 11 STREE D ROAD, L IAL ROAD 11 STREE D PINETOV FT TURN T, TURN F RANK AS	UMLAAS ROAD INGA TOWNSHIP AND EMALANGENI. T, TURN RIGHT 74095 STREET, TURN RIGHT P385, TURN RIGHT N3, .EFT ALEXANDER ROAD, RIGHT TRAFFORD ROAD, LEFT RICHMOND AND RETURN BACK ON THE SAME ROUTE TO ALL UNITS WITHIN T, TURN RIGHT 74095 STREET, TURN RIGHT P385, TURN RIGHT N3, WN, RIGHT STAPLETON ROAD, LEFT M13, LEFT N3, TURN LEFT INTO RUSSELL STREET AND RANK AT THE INTERSECTION OF RUSSELL RIGHT INTO GREY STREET, BECOMING BROAD STREET, RIGHT ABOVE, RETURN TRIP – FROM RANK AT THE INTERSECTION OF		
12.5	ROUTE: UMLAA 22065K2206R40 FROM MPUMAL PASS MARIANH ROAD, LEFT SW MPUMALANGA 22065K2206LS0 FROM MPUMAL PASS MARRIAN BEREA ROAD N STREET AND PI ALTERNATIVE F FROM BEREA R TURN SMITH ST PINE STREET, L	3URG, AND TURN OFF TO R56 UMLAAS ROAD. DND, IXOPO, UMZIMKHULU, KOSTAD TO OFFLOAD MATATI OM MATATIELE TAXI RANK, STATION ROAD, MARKET ROA S ROAD, CAMPERDOWN, CATO RIDGE GEORGEDALE TO 0052047 - MPUMALANGA TO WESTMEAD. ANGA TAXI RANK ON MEYIWA MAIN ROAD, TURN LEFT 201 ILL TOLL PLAZA, LEFT RICHMOND ROAD, LEFT WESTMEAU (ANFIELD ROAD, LEFT INTO TAXI HOLDING ON COMMERCI 0052048 - MPUMALANGA TAXI RANK TO DURBAN. ANGA TAXI RANK ON MEYIWA MAIN ROAD, TURN LEFT 201 0052048 - MPUMALANGA TAXI RANK TO DURBAN. ANGA TAXI RANK ON MEYIWA MAIN ROAD, TURN LEFT 201 HILL TOLL PLAZA, OR N3, LEFT M13, LEFT OLD MAIN ROAD ORTH, RIGHT INTO BEREA ROAD, INTO WEST STREET, LE NE STREET. ROUTE. OAD NORTH, INTO OLD DUTCH ROAD, INTO ALICE STREET REET, RIGHT TURN RUSSELL STREET AND PROCEED TO	AD, 56 TO MPUMALA 11 STREE D ROAD, L IAL ROAD 11 STREE D PINETOV FT TURN T, TURN F RANK AS	UMLAAS ROAD INGA TOWNSHIP AND EMALANGENI. T, TURN RIGHT 74095 STREET, TURN RIGHT P385, TURN RIGHT N3, .EFT ALEXANDER ROAD, RIGHT TRAFFORD ROAD, LEFT RICHMOND AND RETURN BACK ON THE SAME ROUTE TO ALL UNITS WITHIN T, TURN RIGHT 74095 STREET, TURN RIGHT P385, TURN RIGHT N3, WN, RIGHT STAPLETON ROAD, LEFT M13, LEFT N3, TURN LEFT INTO RUSSELL STREET AND RANK AT THE INTERSECTION OF RUSSELL RIGHT INTO GREY STREET, BECOMING BROAD STREET, RIGHT ABOVE, RETURN TRIP – FROM RANK AT THE INTERSECTION OF		

		transport Department: Transport Province of KwaZulu-Nata	GAZETTE LGKZNG28-2021-NOV REGION: ALL
12.8	22065P22068T10	0052032 - MPUMALANGA - PIETERMAR	ITZBURG (VIA CHURCH STREET).
			MLAAS ROAD) INTERCHANGE, N3, MARKET ROAD INTERCHANGE, N3, BHAMBATHA (GREYTOWN)OM / RETIEF TAXI TERMINAL (KPC0013).
		OM BOOM / TAXI TERMINAL (KPC0013 HANGE, N3, P385.), BOOM STREET, MASUKWANA STREET (EAST), ECHO ROAD, ORTHMANN, N3, N3/P338 (UMLAAS
	ALTERNATIVE -	INBOUND	
			ARE (CAMPERDOWN TAXI RANK KPX0021, VR PLANK SQUARE, SHEPSTONE, BISHOP, P418, N3 / DAD INTERCHANGE, N3, BHAMBATHA (GREYTOWN), CHURCH STREET, MASUKWANA (EAST),
	(B) P385, N3, P4 P338 (UMLAAS F		ARE (CAMPERDOWN TAXI RANK KPX 0021), VR PLANK SQUARE, SHEPSTONE, BISHOP, P418, N3 / OAD INTERCHANGE, N3, ARMITAGE, CHATTERTON, BOSHOFF, BOOM STREET, RETIEF STREET, T.
	ALTERNATIVE -	OUTBOUND,	
		ET, MASUKWANA (EAST), ECHO, ORT STONE, BISHOP, P418, N3, P385.	HMANN, N3, N3 / P338 (UMLAAS ROAD) INTERCHANGE, P418, CHURCH STREET, VR PLANK
), ON-RAMP, ONLY OFFLOADING OF PASSENGERS IS PERMITTED. THE LOADING OF IS NOT PERMITTED.
12.9	22065P22065P00	0052043 - MPUMALANGA TO HAMMER	SDALE
	TURN KELY ROA		A MAIN ROAD, TURN LEFT 2011 STREET, TURN RIGHT 74095 STREET, TURN RIGHT P385, RIGHT NGENI INDUSTRIES AND RETURN BACK ON THE SAME ROUTE TO ALL UNITS WITHIN
12.10	22065P2206RK0	0052046 - MPUMALANGA TAXI RANK T	O PINETOWN.
	N3, LEFT M13, P	ASS EVERTON, MAYTIME STORES, KI	ROAD, TURN LEFT 2011 STREET, TURN RIGHT 74095 STREET, TURN RIGHT P385, TURN RIGHT .OOF, LEFT TURN OLD MAIN ROAD, RIGHT ANDERSON ROAD, LEFT TURN STANFIELD LANE, .CK ON THE SAME ROUTE TO ALL UNITS WITHIN MPUMALANGA.

		transport Department: Transport Province of KwaZulu-Natal		GAZETTE LGKZNG28-2021-NOV REGION: ALL
1)	Application Nun	nber: APP0134203	2)	Gazette Number: LGKZNG28-2021-NOV
3)	Applicant: TE KI ID NO. 46092305 Association: QA		4)	Applicant Address: P O BOX 599 BOTHAS HILL 3660
5)	Existing Licence ID NO. 47040753	e Holder : A KHANYILE 330087	6)	Existing Licence Holder Address: P O BOX 452 BOTHA'S HILL PINETOWN KWA-ZULU NATAL 3660
7)	Type of applicat LICENCE	ion: DECEASED TRANSFER AND NEW OPERATING	8)	Operating Licence Number: LKNKZN0110159
9)	Vehicle Type: M	INIBUS TAXI	10)	1 X 9-16 (SEATED) + 0 (STANDING)
11)	Region: DURBA	N WEST		
12.1	21004R21004R00047933 - NYUSWA TO PINETOWN FROM QADINYUSWA RANK ALONG UNNAMED ROADS THROUGH SHELELE, MGOGOZI, MABEDLANA, MLAMBO, MKHIZWANE, EZITHOLENI, MATHEBETHU, MNAMTHA, SHAYAMOYA, SIKHELEKEHLENI, INTO OLD MAIN ROAD PASS VALLEY TRUST, QADI EXTENSION, BOTHA'S HILL, BOTHA'S HILL STATION, PASS KEARSNEY COLLEGE, INTO MKHIZE ROAD, ASSAGAY ROAD, ALONG THE M13 TO HILLCREST TAXI RANK IN INANDA ROAD, RETURN TO THE M13, PASS POLICE STATION, HILDENE, WISTON PARK, GILLETS, MAYTIME CENTRE, KLOOF SHOPPING CENTRE, PROCEED ALONG THE M13 THROUGH FIELD'S HILL TO THE INTERSECTION WITH OLD MAIN ROAD AND RICHMOND ROAD.			
		O OLD MAIN ROAD IN PINETOWN AND PROCEED TO ANDER TE IN THE OPPOSITE DIRECTION.	SON STE	REET TAXI RANK AND RETURN TO THE STARTING POINT ALONG
	ROAD, CLARK R		OND ROA	D, SUZUKA ROAD, KYALAMI ROAD, CIRCUIT ROAD, MALCOLM AD, INTO OLD MAIN ROAD, LEFT INTO ANDERSON STREET INTO ROUTE IN THE OPPOSITE DIRECTION.

2	transport Department: Transport Province of KwaZulu-Natal		GAZETTE LGKZNG28-2021-NOV REGION: ALL
1)	Application Number: APP0134211	2)	Gazette Number: LGKZNG28-2021-NOV
3)	Applicant: TE KHANYILE ID NO. 4609230500088 Association: QADI-NYUSWA TAXI OWNERS ASSOCIATION	4)	Applicant Address: P O BOX 599 BOTHAS HILL 3660
5)	Existing Licence Holder: A KHANYILE ID NO. 4704075330087	6)	Existing Licence Holder Address: P O BOX 599 BOTHA'S HILL PINETOWN KWA-ZULU NATAL 3660
7)	Type of application: DECEASED TRANSFER AND NEW OPERATIN	NG 8)	Operating Licence Number: LGKZN1503000469
9)	Vehicle Type: MINIBUS TAXI	10)	1 X 9-16 (SEATED) + 0 (STANDING)
11)	Region: DURBAN WEST		
12.1	21004R21004R00047933 - NYUSWA TO PINETOWN FROM GADI/NYUSWA RANK ALONG UNNAMED ROADS THROUGH SHELELE, MGOGOZI, MABEDLANA, MLAMBO, MKHIZWANE, EZITHOLENI, MATHEBETHU, MNAMTHA, SHAYAMOYA, SIKHELEKEHLENI, INTO OLD MAIN ROAD PASS VALLEY TRUST, QADI EXTENSION, BOTHA'S HILL, BOTHA'S HILL STATION, PASS KEARSNEY COLLEGE, INTO MKHIZE ROAD, ASSAGAY ROAD, ALONG THE M13 TO HILLCREST TAXI RANK IN INANDA ROAD, RETURN TO THE M13, PASS POLICE STATION, HILDENE, WISTON PARK, GILLETS, MAYTIME CENTRE, KLOOF SHOPPING CENTRE, PROCEED ALONG THE M13 THROUGH FIELD'S HILL TO THE INTERSECTION WITH OLD MAIN ROAD AND RICHMOND ROAD.		
	ALTERNATE: TURN LEFT INTO OLD MAIN ROAD IN PINETOWN AND PROCEED TO AN THE SAME ROUTE IN THE OPPOSITE DIRECTION.	DERSON ST	REET TAXI RANK AND RETURN TO THE STARTING POINT ALONG
	TURN RIGHT INTO RICHMOND ROAD, LEFT INTO TRAFFORD ROAD, HIL ROAD, CLARK ROAD, MOSS ROAD, ALEXANDER ROAD, BACK IN TO RIC ANDERSON TAXI RANK AND RETURN TO THE STARTING POINT ALONG	HMOND ROA	AD, INTO OLD MAIN ROAD, LEFT INTO ANDERSON STREET INTO

		transport Department: Transport Province of KwaZulu-Natal		GAZETTE LGKZNG28-2021-NOV REGION: ALL
1)	Application Nun	nber: APP0134213	2)	Gazette Number: LGKZNG28-2021-NOV
3)	Applicant: TE KI ID NO. 46092305 Association: QA		4)	Applicant Address: P O BOX 599 BOTHAS HILL 3660
5)	Existing Licence ID NO. 47040753	e Holder: A KHANYILE 330087	6)	Existing Licence Holder Address: P O BOX 599 BOTHA'S HILL PINETOWN KWA-ZULU NATAL 3660
7)	Type of applicat	ion: DECEASED TRANSFER AND NEW OPERATING	8)	Operating Licence Number: LGKZN1503000394
9)	Vehicle Type: M	INIBUS TAXI	10)	1 X 9-16 (SEATED) + 0 (STANDING)
11)	Region: DURBA	N WEST		
12.1	21004R21004R00047933 - NYUSWA TO PINETOWN FROM GADI/NYUSWA RANK ALONG UNNAMED ROADS THROUGH SHELELE, MGOGOZI, MABEDLANA, MLAMBO, MKHIZWANE, EZITHOLENI, MATHEBETHU, MNAMTHA, SHAYAMOYA, SIKHELEKEHLENI, INTO OLD MAIN ROAD PASS VALLEY TRUST, QADI EXTENSION, BOTHA'S HILL, BOTHA'S HILL STATION, PASS KEARSNEY COLLEGE, INTO MKHIZE ROAD, ASSAGAY ROAD, ALONG THE M13 TO HILLCREST TAXI RANK IN INANDA ROAD, RETURN TO THE M13, PASS POLICE STATION,HILDENE, WISTON PARK, GILLETS,MAYTIME CENTRE, KLOOF SHOPPING CENTRE, PROCEED ALONG THE M13 THROUGH FIELD'S HILL TO THE INTERSECTION WITH OLD MAIN ROAD AND RICHMOND ROAD.			
		O OLD MAIN ROAD IN PINETOWN AND PROCEED TO ANDER TE IN THE OPPOSITE DIRECTION.	SON STF	REET TAXI RANK AND RETURN TO THE STARTING POINT ALONG
	ROAD, CLARK R		OND ROA	D, SUZUKA ROAD, KYALAMI ROAD, CIRCUIT ROAD, MALCOLM ND, INTO OLD MAIN ROAD, LEFT INTO ANDERSON STREET INTO ROUTE IN THE OPPOSITE DIRECTION.

		transport Department: Transport Province of KwaZulu-Natal		GAZETTE LGKZNG28-2021-NOV REGION: ALL
1)	Application Nun	nber: APP0134194	2)	Gazette Number: LGKZNG28-2021-NOV
3)	Applicant: LB NI ID NO. 76020653 Association: NC	358083	4)	Applicant Address: PO BOX 6825 ZIMBALI KWAZULU-NATAL
				4418
5)	Existing Licence ID NO. NOT APP	Beneficial Holder: NOT APPLICABLE	6)	Existing Licence Holder Address: NOT APPLICABLE
7)	Type of applicat	ion: NEW OPERATING LICENCE	8)	Operating Licence Number: NOTAVAILABLE
9)	Vehicle Type: M	INIBUS	10)	1 X 15 (SEATED) + 0 (STANDING)
11)	Region: DURBA	N WEST		
12.1	OLD KHENANI LI FROM 05H30 AT PROCEED TO S' CHILDREN PROT AND TURN RIGH PROCEED AND , (5) CHILDREN. F AT ZAVUTHA TU ONE (1) CHILD, F 459 AND PROCE TURN LEFT TO J TO LEE PRIMAR TURN LEFT TO J TO HARRY BOD	TRAIGHT TO ROP HOUSING OFFICE PICK UP FOUR (CEED AND TURN RIGHT TO ANOTHER UNNAMED RO TAT THE ROBOT OF GREEN STREET JOIN WHITE S JOINED YELLOW STREET TURN RIGHT PROCEED AT ROM MTHETHWA EZINDIDENI RETURN TO YELLOW RN LEFT JOINED P459 ROAD PROCEED TO ISITHEB ROM DERICK PROCEED TO OTHINI PICK UP TWO (20 STRAIGHT TO ROBOT JOIN P259 ROAD AND TUR OIN R102 ROAD AND TURN RIGHT PROCEED TO DA SCHOOL AND OFF-LOAD SEVEN (7) CHILDREN ANI OIN GRAVEL UNNAMED ROAD PROCEED STRAIGHT ASING PRIMARY SCHOOL AND OFF-LOAD ALL EIGHT	4) CHILDREN AN IAD PROCEED TREET PROCEE EMALHEMPINI STREET TURN L E CLINIC TURN L CHILDREN, FR IN LEFT TO P415 RNELL ROBOT T D RETURN TO D. DOWN AND TUF (8) CHILDREN A	ROCEED SHORTLY TURN LEFT, JOIN ANOTHER UNNAMED ROAD D PROCEED DOWN TO CONCRETE WATER TANK PICK UP TWO (2) URN RIGHT TO UNNAMED ROAD PROCEED TO JOINED PA59 ROAD D TO ZAVUTHA AND TURN LEFT JOINED BROWN STREET TURN RIGHT PROCEED TO MTHETHWA EZINDIDENI PICK UP FIVE EFT PROCEED AND TURN LEFT JOIN BROWN STREET FROCEED EFT TO GRAVEL UNNAMED ROAD PROCEED TO DERIC PICK UP OM OTHINI RETURN TO ISITHEBE CLINIC TURN RIGHT TO JOINED P ROAD PROCEED AND PASS TOTAL FUEL STATION SHORTLY URN RIGHT PROCEED TO DARNELL SUGAR MILL AND TURN RIGHT RANELL ROAD TO JOINED R102 ROAD AND TURN RIGHT PROCEED RN LEFT TO ANOTHER GRAVEL UNNAMED ROAD AND PROCEED IND WAIT THEM TILL HARRY BODASING PRIMARY SCHOOL CLOSE. RIMARY SCHOOL AND BACK TO THEIR SCHOLAR'S DESTINATION.

×		transnart		0 A 7FTTF	
2		transport Department:		GAZETTE	
2		Transport		LGKZNG28-2021-NOV	
	Station and	Province of KwaZulu-Natal		REGION: ALL	
1)	Application Nu	nber: APP0134314	2)	Gazette Number: LGKZNG28-2021-NOV	
3)	Applicant: EN M ID NO. 6806090 Association: ST		4)	Applicant Address: P O BOX 4782 DURBAN	
				KWA ZULU NATAL 4000	
5)	Existing Licenc ID NO. NOT API	e Holder: NOT APPLICABLE PLICABLE	6)	Existing Licence Holder Address: NOT APPLICABLE	
7)	Type of applica	tion: NEW OPERATING LICENCE	8)	Operating Licence Number: NOTAVAILABLE	
9)	Vehicle Type: N	IINIBUS	10)	1 X 12 (SEATED) + 0 (STANDING)	
11)	Region: DURBA	N WEST			
12.1	2206R621004R0	0048150 - ST WENDOLINS TO DURBAN			
				OND ROAD) TURN RIGHT INTO N3 TURN LEFT INTO OLD DUCHT LISH MARKET, RIGHT INTO WARWICK AVENUE RANK NO.107 AND	
	TURN LEFT INT STREET, TURN	O OLD DUTCH ROAD, JOINING ALICE STREET TURN RIGHT	INTO SOI SERVICE	R, TURN LEFT INTO M1 (RICHMOND ROAD) TURN RIGHT INTO N3 DIERS WAY, RIGHT INTO PINE STREET, TURN RIGHT INTO RUSSEL E ROAD TO ENGLISH MARKET, RIGHT INTO WARWICK AVENUE	
	RIGHT INTO N3	ENDOLINS TAXI RANK ALONG KLAARWATER ROAD, DERMA TURN LEFT INTO OLD DUTCH ROAD, RIGHT MARKET ROAD E PROCEED TO TAXI RANK NO.107 AND BACK TO LUGAND.), RIGHT	TO LUGANDA, TURN LEFT INTO INTAKE ROAD, TURN LEFT M1 TURN SERVICE ROAD BEHIND ENGLISH MARKET, TURN LEFT INTO WENDOLINS TAXI RANK.	
	2.4 FROM ST WENDOLINS TAXI RANK TO WELBEDATCH WEST INTO DERMAT ROAD TO LUGANDA TURN RIGHT INTO THORNTREE AVENUE JOINING SAVANNA DRIVE, TURN RIGHT INTO M1, TURN LEFT INTO HANS DETTMAN HIGHWAY (M34) INTO LIMPUS ROAD, LEFT INTO (M5) UNDERWOOD ROAD, TURN RIGHT INTO STAPLETON ROAD, TURN RIGHT M13, TURN LEFT INTO N3, TURN LEFT INTO OLD DUTCH ROAD, RIGHT MARKET ROAD, RIGHT SERVICE ROAD BEHIND ENGLISH MARKET, RIGHT INTO WARWICK AVENUE TAXI RANK NO.107 AND BACK TO WELBEDATCH WEST AND ST WENDOLINS TAXI RANK.				
12.2	2206R621004R0	0048151 - ST WENDOLINS - DURBAN VIA JACOBS			
	TURN RIGHT IN QUALITY STREE	TO M1 (HIGGINSON HIGHWAY), TURN LEFT INTO SOUTH CO	AST RO	RN RIGHT INTO THORNTREE AVENUE JOINING SAVANNA DRIVE, AD (R102) TURN LEFT INTO BARRIER LANE, TURN LEFT INTO MITH STREET, TURN RIGHT INTO WARWICK AVENUE TAXI RANK	
12.3	2206R62206RK0	0051171 - ST WENDOLINS TO PINETOWN			
	HOSPITAL ROA LEFT INTO M1 (RIGHT INTO ALI	D, LEFT INTO MARIANHILL HOSPITAL TAXI RANK AND BACK RICHMOND ROAD) TURN LEFT INTO WESTMEAD ROAD, TUF	INTO HO	ROAD) TURN LEFT INTO ABBOT FRANCIS ROAD, TURN RIGHT INTO SPITAL ROAD, TURN LEFT INTO ABBOT FRANCIS ROAD, TURN INTO CIRCUIT ROAD, TURN RIGHT INTO CLARK ROAD, TURN G OLD MAIN ROAD, TURN RIGHT INTO ANDERSON ROAD STRAIGHT	
	ROAD), TURN L HOSPITAL ROA INTO CIRCUIT F	EFT INTO ABBOT FRANCIS ROAD, TURN RIGHT INTO HOSPI D, TURN LEFT INTO ABBOT FRANCIS ROAD, TURN LEFT INT GOAD, TURN RIGHT INTO CLARK ROAD, TURN RIGHT INTO ANDERS NR RIGHT INTO ANDERSON ROAD STRAIGHT INTO ANDERS	TAL ROA O M1 (RI LEXAND	URN RIGHT INTO INTAKE ROAD, TURN LEFT INTO M1 (RICHMOND D, LEFT INTO MARIANHILL HOSPITAL TAXI RANK AND BACK INTO CHMOND ROAD) TURN LEFT INTO WESTMEAD ROAD, TURN RIGHT ER ROAD, TURN LEFT INTO M1 (RICHMOND ROAD) BECOMING OLD RANK AND BACK TO KLAARWATER TAXI RANK AND ST	
	INTO M1 (RICHM RANK AND BAC WESTMEAD RO (RICHMOND RC	IOND ROAD), TURN LEFT INTO ABBOT FRANCIS ROAD, TUF K INTO HOSPITAL ROAD, TURN LEFT INTO ABBOT FRANCIS AD, TURN RIGHT INTO CIRCUIT ROAD, TURN RIGHT INTO C	RN RIGHT ROAD, T LARK RO RSON RO	ROAD TO LUGANDA, TURN LEFT INTO INTAKE ROAD, TURN LEFT INTO HOSPITAL ROAD, LEFT INTO MARIANHILL HOSPITAL TAXI 'URN LEFT INTO M1 (RICHMOND ROAD) TURN LEFT INTO AD, TURN RICHT INTO ALEXANDER ROAD, TURN LEFT INTO M1 AD STRAIGHT INTO ANDERSON TAXI RANK AND BACK INTO	
	TURN LEFT INT HOSPITAL TAXI INTO WESTMEA M1 (RICHMOND	O M1 (RICHMOND ROAD) TURN LEFT INTO ABBOT FRANCIS RANK AND BACK INTO HOSPITAL ROAD, TURN LEFT INTO A D ROAD, TURN RIGHT INTO CIRCUIT ROAD, TURN RIGHT IN ROAD) BECOMING OLD MAIN ROAD.	ROAD, T ABBOT FI	RN RIGHT TO THORNTREE AVENUE JOINING SAVANNA DRIVE, URN RIGHT INTO HOSPITAL ROAD, LEFT INTO MARIANHILL RANCIS ROAD, TURN LEFT INTO M1 (RICHMOND ROAD) TURN LEFT IXR ROAD, TURN RIGHT INTO ALEXANDER ROAD, TURN LEFT INTO	
12.4	2206R62209WC	00048152 - ST WENDOLINS TO ISIPINGO			
	TURN RIGHT IN		DAST RO	RN RIGHT INTO THORNTREE AVENUE JOINING SAVANNA DRIVE, AD (R102) TURN LEFT INTO PRINCE MCWAYIZENI DRIVE, LEFT INTO WELBEDATCH WEST AND ST WENDOLINS TAXI RANK.	

		transport		GAZETTE
- 7		Department:		LGKZNG28-2021-NOV
4		Transport Province of KwaZulu-Natal		REGION: ALL
1)	Application Nur	nber: APP0134233	2)	Gazette Number: LGKZNG28-2021-NOV
3)	Applicant: CH M	IJWARA	4)	Applicant Address:
	ID NO. 60042102 Association: ST	250086 WENDOLINS KLAARWATER TAXI OWNERS ASS.		PO BOX16 PINETOWN 3600
5)	Existing Licence ID NO. NOT APP	a Holder: NOT APPLICABLE PLICABLE	6)	Existing Licence Holder Address: NOT APPLICABLE
7)	Type of applicat	ion: NEW OPERATING LICENCE	8)	Operating Licence Number: NOTAVAILABLE
9)	Vehicle Type: M	INIBUS	10)	1 X 15 (SEATED) + 0 (STANDING)
11)	Region: DURBA	N WEST		
12.1	2206R621004R0	0048150 - ST WENDOLINS TO DURBAN		
				ND ROAD) TURN RIGHT INTO N3 TURN LEFT INTO OLD DUCHT LISH MARKET, RIGHT INTO WARWICK AVENUE RANK NO.107 AND
	TURN LEFT INTO STREET, TURN	O OLD DUTCH ROAD, JOINING ALICE STREET TURN RIGHT	INTO SOL SERVICE	R, TURN LEFT INTO M1 (RICHMOND ROAD) TURN RIGHT INTO N3 DIERS WAY, RIGHT INTO PINE STREET, TURN RIGHT INTO RUSSEL E ROAD TO ENGLISH MARKET, RIGHT INTO WARWICK AVENUE
	RIGHT INTO N3,		D, RIGHT	TO LUGANDA, TURN LEFT INTO INTAKE ROAD, TURN LEFT M1 TURN SERVICE ROAD BEHIND ENGLISH MARKET, TURN LEFT INTO ' WENDOLINS TAXI RANK.
	SAVANNA DRIVE	E, TURN RIGHT INTO M1, TURN LEFT INTO HANS DETTMAN FO STAPLETON ROAD, TURN RIGHT M13, TURN LEFT INTO BEHIND ENGLISH MARKET, RIGHT INTO WARWICK AVENUI	HIGHWA	TO LUGANDA TURN RIGHT INTO THORNTREE AVENUE JOINING Y (M34) INTO LIMPUS ROAD, LEFT INTO (M5) UNDERWOOD ROAD, I LEFT INTO OLD DUTCH ROAD, RIGHT MARKET ROAD, RIGHT INK NO.107 AND BACK TO WELBEDATCH WEST AND ST
12.2	2206R621004R0	0048151 - ST WENDOLINS - DURBAN VIA JACOBS		
	TURN RIGHT IN QUALITY STREE	TO M1 (HIGGINSON HIGHWAY), TURN LEFT INTO SOUTH CO	DAST ROA	RN RIGHT INTO THORNTREE AVENUE JOINING SAVANNA DRIVE, AD (R102) TURN LEFT INTO BARRIER LANE, TURN LEFT INTO MITH STREET, TURN RIGHT INTO WARWICK AVENUE TAXI RANK
12.3	2206R62206RK0	0051171 - ST WENDOLINS TO PINETOWN		
	HOSPITAL ROAL LEFT INTO M1 (F RIGHT INTO ALE), LEFT INTO MARIANHILL HOSPITAL TAXI RANK AND BACK RICHMOND ROAD) TURN LEFT INTO WESTMEAD ROAD, TUR	INTO HO	ROAD) TURN LEFT INTO ABBOT FRANCIS ROAD, TURN RIGHT INTO ISPITAL ROAD, TURN LEFT INTO ABBOT FRANCIS ROAD, TURN INTO CIRCUIT ROAD, TURN RIGHT INTO CLARK ROAD, TURN G OLD MAIN ROAD, TURN RIGHT INTO ANDERSON ROAD STRAIGHT
	ROAD), TURN LE HOSPITAL ROAD	EFT INTO ABBOT FRANCIS ROAD, TURN RIGHT INTO HOSPI), TURN LEFT INTO ABBOT FRANCIS ROAD, TURN LEFT INT OAD, TURN RIGHT INTO CLARK ROAD, TURN RIGHT INTO A NR RIGHT INTO ANDERSON ROAD STRAIGHT INTO ANDERS	TAL ROA O M1 (RIO	URN RIGHT INTO INTAKE ROAD, TURN LEFT INTO M1 (RICHMOND D, LEFT INTO MARIANHILL HOSPITAL TAXI RANK AND BACK INTO CHMOND ROAD) TURN LEFT INTO WESTMEAD ROAD, TURN RIGHT ER ROAD, TURN LEFT INTO M1 (RICHMOND ROAD) BECOMING OLD RANK AND BACK TO KLAARWATER TAXI RANK AND ST
	INTO M1 (RICHM RANK AND BACI WESTMEAD RO. (RICHMOND RO.	IOND ROAD), TURN LEFT INTO ABBOT FRANCIS ROAD, TUF < INTO HOSPITAL ROAD, TURN LEFT INTO ABBOT FRANCIS AD, TURN RIGHT INTO CIRCUIT ROAD, TURN RIGHT INTO C	RN RIGHT ROAD, T LARK RO RSON RO	ROAD TO LUGANDA, TURN LEFT INTO INTAKE ROAD, TURN LEFT INTO HOSPITAL ROAD, LEFT INTO MARIANHILL HOSPITAL TAXI URN LEFT INTO M1 (RICHMOND ROAD) TURN LEFT INTO AD, TURN RIGHT INTO ALEXANDER ROAD, TURN LEFT INTO M1 AD STRAIGHT INTO ANDERSON TAXI RANK AND BACK INTO
	TURN LEFT INTO HOSPITAL TAXI INTO WESTMEA M1 (RICHMOND	D M1 (RICHMOND ROAD) TURN LEFT INTO ABBOT FRANCIS RANK AND BACK INTO HOSPITAL ROAD, TURN LEFT INTO / D ROAD, TURN RIGHT INTO CIRCUIT ROAD, TURN RIGHT IN ROAD) BECOMING OLD MAIN ROAD.	ROAD, T ABBOT FR	RN RIGHT TO THORNTREE AVENUE JOINING SAVANNA DRIVE, URN RIGHT INTO HOSPITAL ROAD, LEFT INTO MARIANHILL RANCIS ROAD, TURN LEFT INTO M1 (RICHMOND ROAD) TURN LEFT IX ROAD, TURN RIGHT INTO ALEXANDER ROAD, TURN LEFT INTO
12.4	2206R62209WC0	00048152 - ST WENDOLINS TO ISIPINGO		
	TURN RIGHT IN		DAST ROA	RN RIGHT INTO THORNTREE AVENUE JOINING SAVANNA DRIVE, AD (R102) TURN LEFT INTO PRINCE MCWAYIZENI DRIVE, LEFT INTO WELBEDATCH WEST AND ST WENDOLINS TAXI RANK.

		transport Department: Transport Province of KwaZulu-Natal		GAZETTE LGKZNG28-2021-NOV REGION: ALL
1)	Application Nur	nber: APP0133641	2)	Gazette Number: LGKZNG28-2021-NOV
3)	Applicant: PL Z ID NO. 7111160 Association: QA		4)	Applicant Address: P O BOX 643 BOTHAS HILL 3660
5)	Existing Licenc ID NO. NOT APP	e Holder: NOT APPLICABLE PLICABLE	6)	Existing Licence Holder Address: NOT APPLICABLE
7)	Type of applicat	tion: NEW OPERATING LICENCE	8)	Operating Licence Number: LGKZN1503000796
9)	Vehicle Type: M	INIBUS TAXI	10)	1 X 9-16 (SEATED) + 0 (STANDING)
11)	Region: DURBA	N WEST		
12.1	FROM QADI/NYU MATHEBETHU, I HILL STATION, F RETURN TO TH	MNAMATHA, SHAYAMOYA, SIKHELEKEHLENI, INTO O PASS KEARSNEY COLLEGE, INTO MKHIZE ROAD, ASS	LD MAIN ROAD I SAGAY ROAD, AI RK, GILLETS,MA	DZI, MABEDLANA, MLAMBO, MKHIZWANE, EZITHOLENI, PASS VALLEY TRUST, QADI EXTENSION, BOTHA'S HILL, BOTHA'S LONG THE M13 TO HILLCREST TAXI RANK IN INANDA ROAD, YTIME CENTRE, KLOOF SHOPPING CENTRE, PROCEED ALONG D RICHMOND ROAD.
	ALTERNATE: TURN LEFT INTO OLD MAIN ROAD IN PINETOWN AND PROCEED TO ANDERSON STREET TAXI RANK AND RETURN TO THE STARTING POINT ALONG THE SAME ROUTE IN THE OPPOSITE DIRECTION.			
	ROAD, CLARK R		RICHMOND ROA	D, SUZUKA ROAD, KYALAMI ROAD, CIRCUIT ROAD, MALCOLM ID, INTO OLD MAIN ROAD, LEFT INTO ANDERSON STREET INTO ROUTE IN THE OPPOSITE DIRECTION.

-

1		transport		GAZETTE
2		Transport		LGKZNG28-2021-NOV
~		Province of KwaZulu-Natal		REGION: ALL
1)	Application Nur	nber: APP0133692	2)	Gazette Number: LGKZNG28-2021-NOV
3)	Applicant: T MC ID NO. 7112195 Association: MF		4)	Applicant Address: A 951 MOLULI RD MPUMALANGA
5)	Existing Licenc ID NO. NOT APP	e Holder: NOT APPLICABLE PLICABLE	6)	3699 Existing Licence Holder Address: NOT APPLICABLE
7)	Type of applicat	tion: NEW OPERATING LICENCE	8)	Operating Licence Number: LGKZN1503000966
9)	Vehicle Type: M		10)	1 X 9-16 (SEATED) + 0 (STANDING)
11)	Region: DURBA			
12.1	22065P22065Q0	0052034 - MPUMALANGA TAXI RANK TO CATO RIDGE AND	ABBATOIF	R.
		ANGA TAXI RANK – MEYIWA MAIN ROAD, TURN LEFT 2011 3 423 / EDDY HAGAN, DRIVE INTO CATO RIDGE ABBATTOIR 1		TURN RIGHT 74095 STREET, TURN LEFT P385 BECOMING R103/P1-
12.2		0052033 - MPUMALANGA – CAMPERDOWN.		
		// MPUMALANGA. 3, P418, CHURCH STREET, VR PLANK SQUARE TO CAMPER	RDOWN T	AXI RANK – ADJACENT TO CAMPERDOWN STATION (KPC 0021).
	OUTBOUND: FR ROUTE: VR PLA	OM CAMPERDOWN TAXI RANK – ADJACENT TO CAMPERD NK SQUARE, SHEPSTONE, BISHOP, P418, N3, P385 TO MPU	OWN STA JMALANG	TION (KPC0021) A.
12.3	22065P22065P0	0052035 - MPUMALANGA TAXI RANK TO UMLAAS ROAD.		
	P385, TURN LEF	T R603.		TURN LEFT 2011 STREET, TURN RIGHT 74095 STREET, TURN LEFT
	ROUTE: GEORGEDALE, CATO RIDGE, CAMPERDOWN DESTINATION UMLAAS ROAD. OUTBOUND: FROM UMLAAS ROAD, R603, N3, MPUMALANGA / INCHANGA / CATO RIDGE OFF-RAMP – JOIN R103, TURN RIGHT GEORGEDALE ROAD, MEYIWA MAIN ROAD. ROUTE: CAMPERDOWN, CATO RIDGE, GEORGEDALE DESTINATION MPUMALANGA TOWNSHIP (ALL SECTIONS INCLUDING EMALANGENI).			
12.4		0052040 - MPUMALANGA TAXI RANK TO MATATIELE.		TOWNSHIT (ALL SECTIONS INCLUDING LIMALANGLIN).
	PIETERMARITZE	M MPUMALANGA TAXI RANK, TURN RIGHT TO MEYIWA ROA SURG, AND TURN OFF TO R56 UMLAAS ROAD. OND, IXOPO, UMZIMKHULU, KOSTAD TO OFFLOAD MATATI		LEFT TO GEORGEDALE ROAD, JOIN R103, N3 TO KET STREET, STATION ROAD, INTO MATATIELE TAXI RANK.
	OUTBOUND: FR ROUTE: UMLAA	OM MATATIELE TAXI RANK, STATION ROAD, MARKET ROAI S ROAD, CAMPERDOWN, CATO RIDGE GEORGEDALE TO M	d, 56 to l Mpumala	JMLAAS ROAD NGA TOWNSHIP AND EMALANGENI.
12.5	22065K2206R40	0052047 - MPUMALANGA TO WESTMEAD.		
	PASS MARIANH	ILL TOLL PLAZA, LEFT RICHMOND ROAD, LEFT WESTMEAD	ROAD, L	, TURN RIGHT 74095 STREET, TURN RIGHT P385, TURN RIGHT N3, EFT ALEXANDER ROAD, RIGHT TRAFFORD ROAD, LEFT RICHMOND AND RETURN BACK ON THE SAME ROUTE TO ALL UNITS WITHIN
12.6	22065K2206LS0	0052048 - MPUMALANGA TAXI RANK TO DURBAN.		
	PASS MARRIAN	HILL TOLL PLAZA, OR N3, LEFT M13, LEFT OLD MAIN ROAD ORTH, RIGHT INTO BEREA ROAD, INTO WEST STREET, LEF	PINETOV	", TURN RIGHT 74095 STREET, TURN RIGHT P385, TURN RIGHT N3, NN, RIGHT STAPLETON ROAD, LEFT M13, LEFT N3, TURN LEFT INTO RUSSELL STREET AND RANK AT THE INTERSECTION OF RUSSELL
	ALTERNATIVE F	ROUTE.		
	TURN SMITH ST	OAD NORTH, INTO OLD DUTCH ROAD, INTO ALICE STREET REET, RIGHT TURN RUSSELL STREET AND PROCEED TO F EFT TURN INTO N3, FROM THE N3 DRIVE BACKWARDS ON	RANK AS	IGHT INTO GREY STREET, BECOMING BROAD STREET, RIGHT ABOVE, RETURN TRIP – FROM RANK AT THE INTERSECTION OF IE ROUTE AS THE FORWARD TRIP.
12.7	22065K22065K0	0052050 - CHARTER SERVICE.		
	FROM MPUMAL	ANGA TAXI RANK TO POINT WITHIN THE PROVINCE OF KZI	N ONLY.N	O PICKING UP OR SETTING DOWN OF PASSENGERS EN ROUTE.

-

		transport Department: Transport Province of KwaZulu-Nata l		GAZETTE LGKZNG28-2021-NOV REGION: ALL
12.8	22065P22068T10	0052032 - MPUMALANGA - PIETERMARITZB	URG (VIA CHURCH STREET).	
		M MPUMALANGA, P385, N3, N3/P338 (UMLA IKWANA (EAST), BOOM STREET TO BOOM (INTERCHANGE, N3, BHAMBATHA (GREYTOWN),
		OM BOOM / TAXI TERMINAL (KPC0013), BO HANGE, N3, P385.	OM STREET, MASUKWANA STREET (EAST), E	CHO ROAD, ORTHMANN, N3, N3/P338 (UMLAAS
	ALTERNATIVE -	INBOUND		
			(CAMPERDOWN TAXI RANK KPX0021, VR PLAI INTERCHANGE, N3, BHAMBATHA (GREYTOWN	NK SQUARE, SHEPSTONE, BISHOP, P418, N3 / N), CHURCH STREET, MASUKWANA (EAST),
	P338 (UMLAAS F			ANK SQUARE, SHEPSTONE, BISHOP, P418, N3 / N, BOSHOFF, BOOM STREET, RETIEF STREET,
	ALTERNATIVE -	OUTBOUND,		
		ET, MASUKWANA (EAST), ECHO, ORTHMAN STONE, BISHOP, P418, N3, P385.	NN, N3, N3 / P338 (UMLAAS ROAD) INTERCHAN	IGE, P418, CHURCH STREET, VR PLANK
			-RAMP, ONLY OFFLOADING OF PASSENGERS DT PERMITTED.	S IS PERMITTED. THE LOADING OF
12.9	22065P22065P0	0052043 - MPUMALANGA TO HAMMERSDAL	E	
	TURN KELY RO		AIN ROAD, TURN LEFT 2011 STREET, TURN RI NI INDUSTRIES AND RETURN BACK ON THE S	GHT 74095 STREET, TURN RIGHT P385, RIGHT SAME ROUTE TO ALL UNITS WITHIN
12.10	22065P2206RK0	0052046 - MPUMALANGA TAXI RANK TO PI	NETOWN.	
	N3, LEFT M13, P	ASS EVERTON, MAYTIME STORES, KLOOF	.D, TURN LEFT 2011 STREET, TURN RIGHT 74(; LEFT TURN OLD MAIN ROAD, RIGHT ANDER: DN THE SAME ROUTE TO ALL UNITS WITHIN N	

		transport Department: Transport Province of KwaZulu-Natal		GAZETTE LGKZNG28-2021-NOV REGION: ALL
1)	Application Nur	nber: APP0093959	2)	Gazette Number: LGKZNG28-2021-NOV
3)	Applicant: KI M ID NO. 68032409 Association: KL		4)	Applicant Address: P.O BOX 3890 LADYSMITH 3370
5)	Existing Licenc ID NO. NOT APP	e Holder: NOT APPLICABLE PLICABLE	6)	Existing Licence Holder Address: NOT APPLICABLE
7)	Type of application	ion: ADD AUTHORISATIONS/ROUTES	8)	Operating Licence Number: LGKZN0303001046
9)	Vehicle Type: M		10)	1 X 15 (SEATED) + 0 (STANDING)
11)	Region: UTHUK	ELA		
12.1	A INBOUND: FRU INTO HELPMEK, ROAD,TURN LEI LEFT INTO CRA INTO MURCHISC LYELL STREET	AAR ROAD LOAD AND OFFLOAD INTO DANSKRAAL FT INTO THOMPSON ROAD INTO ILLING ROAD LOAD WSHAW ROAD INTO LYEEL STREET, TURNRIGHT IN IN STREET OFFLOAD ALONG MURCHISON TURN LE FAXI RANK.	G SHAKA STREET LOAD AND OFFLO) AND OFFLOAD A TO LYELL STREET EFT INTO KING ST	TE ONE TURN INTO P325 LOAD AND OFFLOAD, ALONG P325 TURN LEFT AD, ALONG HELPMEKAAR ROAD TURN LEFT INTO NEWCASTLE LONG ILLING ROAD TURN RIGHT INTO ALFRED STREET TURN "TAXI RANK.OR PROCEED ALONG ALFRED STREET, TURN LEFT REET TURN LEFT INTO LYELL STREET AND TURN RIGHT INTO URN RIGHT INTO LYELL STREET ALONG LYEEL STREET INTO
	CRASHSHAW R		ROAD ALONG NEV	WCASTLE ROAD TURN RIGHT INTO HELPMEKAAR ROAD ALONG
	ROUTE TWO A. INBOUND : FF INDUSTRIAL AR		A ROAD ALONG S	TIMELA ROAD TURN LEFT INTO P333 TURN LEFT INTO EZAKHENI
	B. OUTBOUND:U	ISE THE SAME ROUTE AS PER FORWARD ROUTE.		

		transport Department: Transport Province of KwaZulu-Natal		GAZETTE LGKZNG28-2021-NOV REGION: ALL
1)	Application Nur	nber: APP0096775	2)	Gazette Number: LGKZNG28-2021-NOV
3)	ID NO. 9210020	NAZI ZODWA DHLALISA 306086 IPRIVER TAXI ASSOCIATION	4)	Applicant Address: PO BOX 1541 EZAKHENI 3381
5)	Existing Licenc ID NO. NOT APP	e Holder: NOT APPLICABLE PLICABLE	6)	Existing Licence Holder Address: NOT APPLICABLE
7)	Type of applicat	tion: ADD AUTHORISATIONS/ROUTES	8)	Operating Licence Number: LGKZN0303000442
9)	Vehicle Type: M	INIBUS	10)	1 X 15 (SEATED) + 0 (STANDING)
11)	Region: UTHUK	ELA		
12.1	A INBOUND: FR INTO HENDREK, ROAD, TURN LEI LEFT INTO CRA' INTO MURCHISO LYELL STREET B. OUTBOUND: CRASHSHAW R HELPMEKAAR F	AAR ROAD LOAD AND OFFLOAD INTO DANSKRAAL I FT INTO THOMPSON ROAD INTO ILLING ROAD LOAD WSHAW ROAD INTO VEEL STREET,TURNRIGHT IN DN STREET OFFLOAD ALONG MURCHISON TURN LE TAXI RANK. FROM LYELL STREET TAXI RANK TURN LEFT INTO	G SHAKA STREET LOAD AND OFFLO O AND OFFLOAD A TO LYELL STREET EFT INTO KING ST QUEEN STREET, T ROAD ALONG NEY	TURN INTO P325 LOAD AND OFFLOAD,ALONG P325 TURN LEFT IAD,ALONG HELPMEKAAR ROAD TURN LEFT INTO NEWCASTLE IAONG ILLING ROAD TURN RIGHT INTO ALFRED STREET TURN I TAXI RANK OR PROCEED ALONG ALFRED STREET,TURN LEFT REET TURN LEFT INTO LYELL STREET AND TURN RIGHT INTO FURN RIGHT INTO LYELL STREET ALONG LYEEL STREET INTO WCASTLE ROAD TURN RIGHT INTO HELPMEKAAR ROAD ALONG
	INDUSTRIAL AR		A ROAD ALONG S	TIMELA ROAD TURN LEFT INTO P333 TURN LEFT INTO EZAKHENI

	bepartmer Transport Province of			GAZETTE LGKZNG28-2021-NOV REGION: ALL
1)	Application Number: APP0105	622	2)	Gazette Number: LGKZNG28-2021-NOV
3)	Applicant: NJ NGWENYA ID NO. 5908230322082 Association: KLIPRIVER TAXI	ASSOCIATION	4)	Applicant Address: A773 NGONYAMA STREET EZAKHENI 3381
5)	Existing Licence Holder: NOT ID NO. NOT APPLICABLE	APPLICABLE	6)	Existing Licence Holder Address: NOT APPLICABLE
7)	Type of application: ADD AUT	IORISATIONS/ROUTES	8)	Operating Licence Number: LGKZN0303001398
9)	Vehicle Type: MINIBUS		10)	1 X 15 (SEATED) + 0 (STANDING)
11)	Region: UTHUKELA			
12.1	2202DH2100BF00051129 - UMBU	WANE TO LADYSMITH / LYELL STRE	ET TAXI RANK	
	INBOUND FROM TSAKANE TAXI RANK COM LEFT INTO ILLING ROAD, OFFLO TAXI RANK.	IMUNITY HALL, TURN RIGHT INTO TS AD AND LOAD AND TURN INTO ALFR	AKANE ROAD T ED STREET, TU	TURN RIGHT INTO MADIBA ROAD INTO CEMETRY ROAD, TURN RN LEFT INTO CRAWSHAW ROAD AND TURN INTO LYLL STREET
	ALTERNATIVELY, FROM ALFREE RANK.	STREET TURN LEFT INTO MURCHIS	ON STREET, TU	IRN LEFT INTO KING STREET TURN INTO LYELL STREET TAXI
		IMUNITY HALL, TURN LEFT INTO TSA 'URN LEFT INTO BLUE STREET, TURI		URN LEFT INTO PIETERS, TURN LEFT INTO WESTERN GATE IETERS TAXI RANK.
	ALTERNATIVELY, FROM PIETERS BLUE STREET, TURN LEFT INTO		, TURN RIGHT I	NTO PIETERS INDISTRIAL AREAS IN PIETERS, TURN LEFT INTO

		transport Department: Transport Province of KwaZulu-Natal		GAZETTE LGKZNG28-2021-NOV REGION: ALL
1)	Application Nun	nber: APP0125319	2)	Gazette Number: LGKZNG28-2021-NOV
3)	Applicant: NJ N ID NO. 59082303 Association: KL		4)	Applicant Address: A773 NGONYAMA STREET EZAKHENI 3381
5)	Existing Licence ID NO. NOT APP	B Holder: NOT APPLICABLE LICABLE	6)	Existing Licence Holder Address: NOT APPLICABLE
7)	Type of applicat	ion: ADD AUTHORISATIONS/ROUTES	8)	Operating Licence Number: LGKZN0303001644
9)	Vehicle Type: M	INIBUS	10)	1 X 15 (SEATED) + 0 (STANDING)
11)	Region: UTHUK	ELA		
12.1	A INBOUND: FRO INTO HELPMEKA ROAD, TURN LEF LEFT INTO CRAV INTO MURCHISC LYELL STREET	VAR ROAD LOAD AND OFFLOAD INTO DANSKRAAL L FT INTO THOMPSON ROAD INTO ILLING ROAD LOAD WSHAW ROAD INTO LYEEL STREET, TURNRIGHT INT IN STREET OFFLOAD ALONG MURCHISON TURN LE FAXI RANK.	S SHAKA STREET OAD AND OFFLO AND OFFLOAD A O LYELL STREET FT INTO KING ST	TURN INTO P325 LOAD AND OFFLOAD,ALONG P325 TURN LEFT AD,ALONG HELPMEKAAR ROAD TURN LEFT INTO NEWCASTLE LONG ILLING ROAD TURN RIGHT INTO ALFRED STREET TURN TAXI RANK.OR PROCEED ALONG ALFRED STREET,TURN LEFT REET TURN LEFT INTO LYELL STREET AND TURN RIGHT INTO
	CRASHSHAW RO		ROAD ALONG NEV	'URN RIGHT INTO LYELL STREET ALONG LYEEL STREET INTO WCASTLE ROAD TURN RIGHT INTO HELPMEKAAR ROAD ALONG INTO SHAKA STREET IN EZAKHENI TAXI RANK
	ROUTE TWO A. INBOUND : FR INDUSTRIAL ARI		ROAD ALONG S	TIMELA ROAD TURN LEFT INTO P333 TURN LEFT INTO EZAKHENI
	B. OUTBOUND:U	SE THE SAME ROUTE AS PER FORWARD ROUTE.		

		transport Department: Transport Province of KwaZulu-Natal		GAZETTE LGKZNG28-2021-NOV REGION: ALL
1)	Application Nun	nber: APP0125356	2)	Gazette Number: LGKZNG28-2021-NOV
3)	Applicant: ZE SI ID NO. 48062154 Association: KL		4)	Applicant Address: P O BOX 1090 LADYSMITH KWAZULU NATAL
5)	Existing Licence ID NO. NOT APP	9 Holder: NOT APPLICABLE LICABLE	6)	3381 Existing Licence Holder Address: NOT APPLICABLE
7)	Type of applicat	ion: ADD AUTHORISATIONS/ROUTES	8)	Operating Licence Number: LGKZN0303000726
9)	Vehicle Type: M		10)	1 X 13 (SEATED) + 0 (STANDING)
11)	Region: UTHUK	ELA		
12.1	A INBOUND: FRO INTO HELPMEKA ROAD, TURN LEF LEFT INTO CRAV INTO MURCHISC LYELL STREET 1	VAR ROAD LOAD AND OFFLOAD INTO DANSKRAAL LOAD FT INTO THOMPSON ROAD INTO ILLING ROAD LOAD AND WSHAW ROAD INTO LYEEL STREET, TURNRIGHT INTO LY IN STREET OFFLOAD ALONG MURCHISON TURN LEFT IN FAXI RANK.	AKA STREET AND OFFLO OFFLOAD A ELL STREE ITO KING ST	I TURN INTO P325 LOAD AND OFFLOAD,ALONG P325 TURN LEFT JAD,ALONG HELPMEKAAR ROAD TURN LEFT INTO NEWCASTLE ALONG ILLING ROAD TURN RIGHT INTO ALFRED STREET TURN T TAXI RANK.OR PROCEED ALONG ALFRED STREET,TURN LEFT IREET TURN LEFT INTO LYELL STREET AND TURN RIGHT INTO
	CRASHSHAW RO		ALONG NE	TURN RIGHT INTO LYELL STREET ALONG LYEEL STREET INTO WCASTLE ROAD TURN RIGHT INTO HELPMEKAAR ROAD ALONG ' INTO SHAKA STREET IN EZAKHENI TAXI RANK
	ROUTE TWO A. INBOUND : FR INDUSTRIAL ARI		AD ALONG S	STIMELA ROAD TURN LEFT INTO P333 TURN LEFT INTO EZAKHENI
	B. OUTBOUND:U	SE THE SAME ROUTE AS PER FORWARD ROUTE.		

		transport Department: Transport Province of KwaZulu-Natal		GAZETTE LGKZNG28-2021-NOV REGION: ALL
1)	Application Nur	nber: APP0125381	2)	Gazette Number: LGKZNG28-2021-NOV
3)	Applicant: M S⊦ ID NO. 47120454 Association: KL		4)	Applicant Address: P.O. BOX 1090 EZAKHENI KWAZULU-NATAL
5)	Existing Licence ID NO. NOT APP	e Holder: NOT APPLICABLE PLICABLE	6)	3381 Existing Licence Holder Address: NOT APPLICABLE
7)	Type of applicat	tion: ADD AUTHORISATIONS/ROUTES	8)	Operating Licence Number: LGKZN0303000166
9)	Vehicle Type: M	INIBUS	10)	1 X 15 (SEATED) + 0 (STANDING)
11)	Region: UTHUK	ELA		
12.1	A INBOUND: FRO INTO HELPMEKA ROAD,TURN LEF LEFT INTO CRA	AAR ROAD LOAD AND OFFLOAD INTO DANSKRAAL LO TT INTO THOMPSON ROAD INTO ILLING ROAD LOAD WSHAW ROAD INTO LYEEL STREET,TURNRIGHT INTO N STREET OFFLOAD ALONG MURCHISON TURN LEF	SHAKA STREE DAD AND OFFLO AND OFFLOAD D LYELL STREE	ITE ONE T TURN INTO P325 LOAD AND OFFLOAD,ALONG P325 TURN LEFT AD,ALONG HELPMEKAAR ROAD TURN LEFT INTO NEWCASTLE ALONG ILLING ROAD TURN RIGHT INTO ALFRED STREET TURN T TAXI RANK.OR PROCEED ALONG ALFRED STREET,TURN LEFT IREET TURN LEFT INTO LYELL STREET AND TURN RIGHT INTO
	CRASHSHAW R		OAD ALONG NE	TURN RIGHT INTO LYELL STREET ALONG LYEEL STREET INTO WCASTLE ROAD TURN RIGHT INTO HELPMEKAAR ROAD ALONG ' INTO SHAKA STREET IN EZAKHENI TAXI RANK
	ROUTE TWO A. INBOUND : FF INDUSTRIAL AR		ROAD ALONG S	STIMELA ROAD TURN LEFT INTO P333 TURN LEFT INTO EZAKHENI
		JSE THE SAME ROUTE AS PER FORWARD ROUTE.		

		Cransport Department: Transport Province of KwaZulu-Natal		GAZETTE LGKZNG28-2021-NOV REGION: ALL
1)	Application Numb	er: APP0125854	2)	Gazette Number: LGKZNG28-2021-NOV
3)	Applicant: BE MD ID NO. 530825074 Association: KLIP		4)	Applicant Address: 31 PENDY STREET LADYSMITH 3370
5)	Existing Licence I ID NO. NOT APPLI	Iolder: NOT APPLICABLE CABLE	6)	Existing Licence Holder Address: NOT APPLICABLE
7)	Type of applicatio	n: ADD AUTHORISATIONS/ROUTES	8)	Operating Licence Number: LKNKZN0111626
9)	Vehicle Type: NO	AVAILABLE	10)	1 X 15 (SEATED) + 0 (STANDING)
11)	Region: UTHUKEL	A		
12.1	A INBOUND: FROM INTO HELPMEKAA ROAD, TURN LEFT LEFT INTO CRAWS INTO MURCHISON LYELL STREET TA B. OUTBOUND: FFC CRASHSHAW ROA HELPMEKAAR RO, ROUTE TWO A. INBOUND : FRO	R ROAD LOAD AND OFFLOAD INTO DANSKRAAL I INTO THOMPSON ROAD INTO ILLING ROAD LOAD HAW ROAD INTO LYEEL STREET, TURNRIGHT IN STREET OFFLOAD ALONG MURCHISON TURN LE KI RANK. OM LYELL STREET TAXI RANK TURN LEFT INTO D ALONG CRAWSHAW ROAD INTO NEWCASTLE I ID TURN RIGHT INTO P323 ROAD ALONG P325 R M EZAKHENI D SECTION BUS TERMINUS STIMEL/	G SHAKA STREET LOAD AND OFFLO J AND OFFLOAD A TO LYELL STREET FT INTO KING ST QUEEN STREET,T ROAD ALONG NEV DAD TURN RIGHT	TURN INTO P325 LOAD AND OFFLOAD, ALONG P325 TURN LEFT AD, ALONG HELPMEKAAR ROAD TURN LEFT INTO NEWCASTLE LONG ILLING ROAD TURN RIGHT INTO ALFRED STREET TURN TAXI RANK OR PROCEED ALONG ALFRED STREET, TURN LEFT REET TURN LEFT INTO LYELL STREET AND TURN RIGHT INTO 'URN RIGHT INTO LYELL STREET ALONG LYEEL STREET INTO WCASTLE ROAD TURN RIGHT INTO HELPMEKAAR ROAD ALONG
	INDUSTRIAL AREA B. OUTBOUND:USI	(PIETERS). E THE SAME ROUTE AS PER FORWARD ROUTE.		

		transport Department: Transport Province of KwaZulu-Natal		GAZETTE LGKZNG28-2021-NOV REGION: ALL
1)	Application Num	ber: APP0126538	2)	Gazette Number: LGKZNG28-2021-NOV
3)	Applicant: M B M ID NO. 65052557 Association: KL		4)	Applicant Address: PO BOX 1252 LADYSMITH KWA-ZULU NATAL 3370
5)	Existing Licence ID NO. NOT APP	B Holder: NOT APPLICABLE LICABLE	6)	Existing Licence Holder Address: NOT APPLICABLE
7)	Type of applicat	ion: ADD AUTHORISATIONS/ROUTES	8)	Operating Licence Number: LKNKZN0128281
9)	Vehicle Type: N	OT AVAILABLE	10)	1 X 13 (SEATED) + 0 (STANDING)
11)	Region: UTHUK	ELA		
12.1	A INBOUND: FRO INTO HELPMEKA ROAD, TURN LEF LEFT INTO CRAW	VAR ROAD LOAD AND OFFLOAD INTO DANSKRAAL L T INTO THOMPSON ROAD INTO ILLING ROAD LOAD VSHAW ROAD INTO LYEEL STREET,TURNRIGHT INT IN STREET OFFLOAD ALONG MURCHISON TURN LE	G SHAKA STREET OAD AND OFFLO AND OFFLOAD A TO LYELL STREET	TE ONE TURN INTO P325 LOAD AND OFFLOAD,ALONG P325 TURN LEFT AD,ALONG HELPMEKAAR ROAD TURN LEFT INTO NEWCASTLE LONG ILLING ROAD TURN RIGHT INTO ALFRED STREET TURN TAXI RANK.OR PROCEED ALONG ALFRED STREET,TURN LEFT REET TURN LEFT INTO LYELL STREET AND TURN RIGHT INTO
	CRASHSHAW RC		ROAD ALONG NEV	URN RIGHT INTO LYELL STREET ALONG LYEEL STREET INTO VCASTLE ROAD TURN RIGHT INTO HELPMEKAAR ROAD ALONG INTO SHAKA STREET IN EZAKHENI TAXI RANK
	ROUTE TWO A. INBOUND : FR INDUSTRIAL ARE		A ROAD ALONG S	TIMELA ROAD TURN LEFT INTO P333 TURN LEFT INTO EZAKHENI
	B. OUTBOUND:U	SE THE SAME ROUTE AS PER FORWARD ROUTE.		

		transport Department: Transport Province of KwaZulu-Natal		GAZETTE LGKZNG28-2021-NOV REGION: ALL
1)	Application Nun	nber: APP0134136	2)	Gazette Number: LGKZNG28-2021-NOV
3)	Applicant: SI NE ID NO. 88060812 Association: HC		4)	Applicant Address: PO BOX81 THORVILLE 3760
5)	Existing Licence ID NO. NOT APP	• Holder: NOT APPLICABLE LICABLE	6)	Existing Licence Holder Address: NOT APPLICABLE
7)	Type of applicat	ion: NEW OPERATING LICENCE	8)	Operating Licence Number: LGKZN0403001484
9)	Vehicle Type: M	INIBUS TAXI	10)	1 X 9-16 (SEATED) + 0 (STANDING)
11)	Region: UMGUN	IGUNDLOVU		
12.1	22068T21004R10	047686 - HOPEWELL TO DURBAN		
		OUND) FROM (ORIGIN): HOPEWELL TAXI RANK P117 TURN) FROM (ORIGIN): DURBAN VIA N3, P338, P117		P117, P338, N3 (P400, MR1-1, N3) TO (DESTINATION): DURBAN N): HOPEWELL TAXI RANK P117 (KPX001)
12.2	22068T2100D510	047689 - HOPEWELL TO MATATIELE		
	INBOUND FROM MATATIELE.	: HOPEWELL TAXI RANK P117 (KPX0001) VIA P117, P	338, MR5, DURB	AN, CHILLEY, SHEPSTONE, RETURN SHEPSTONE, MR5, (N2) TO
	OUTBOUND FRO TAXI RANK P117		N SHEPSTONE, (CHILLEY, DURBAN, MR5, P388, P117 TO (DESTINATION): HOPEWELL
12.3	22068T2100H300	047690 - HOPEWELL TO PIETERMARITZBURG.		
		: HOPEWELL TAXI RANK P117(KPX0001) VIA P117, P3 ES TO EAST(KPC0027).	338, MR5, RICHM	OND, ALEXANDRA, COLLEGE, WEST, BERG TO BERG STREET
		M: BERG STREET RANK NO.4-JAMES TO EAST (KPC TO HOPEWELL TAXI RANK P117 (KPX001).	0027) VIA BERG	EAST, PIETERMARITZ, WEST, COLLEGE, ALEXANDRA, RICHMOND,
	CONDITIONS: NO	D PICKING UP OR SETTING DOWN OF PASSENGERS	BETWEEN EAS	AND FOXHILL ON BOTH FORWARD AND RETURN TRIPS.

	transport Department: Transport Province of KwaZulu-Natal		GAZETTE LGKZNG28-2021-NOV REGION: ALL
1)	Application Number: APP0134152	2)	Gazette Number: LGKZNG28-2021-NOV
3)	Applicant: SS MOODLEY ID NO. 7605120188080 Association: CITY TAXI OWNERS ASSOCIATION	4)	Applicant Address: 7 STERCULIA CRESCENT MOUNTAIN RISE PIETERMARITZBURG 3201
5)	Existing Licence Holder: NA KHAN ID NO. 5808195247086	6)	Existing Licence Holder Address: 95 VEERAPPA RD NORTHDALE, PMBURG KWA ZULU NATAL 3207
7)	Type of application: NORMAL TRANSFER	8)	Operating Licence Number: LGKZN0403001457
9)	Vehicle Type: MINIBUS	10)	1 X 15 (SEATED) + 0 (STANDING)
11)	Region: UMGUNGUNDLOVU		
12.1	2001A721004R10047276 - RETIEF STREET TAXI RANK – DURBAN M INBOUND (FORWARD) FROM (ORIGIN): RETIEF STREET RANK NO GARRIEL, CHURCH, RETIEF, PRINCE ALFRED, ECHO, OHRTMANN OUTBOUND (RETURN)FROM (ORIGIN): DURBAN VIA N3, CHURCH, RETIEF TO (.3-CHURCH STREE , N3 TO (DESTINAT	ION)DURBAN

	transport Department: Transport Province of KwaZulu-Natal		GAZETTE LGKZNG28-2021-NOV REGION: ALL			
1)	Application Number: APP0134154	2)	Gazette Number: LGKZNG28-2021-NOV			
3)	Applicant: SS MOODLEY ID NO. 7605120188080 Association: NORTHERN SUBURBS TAXI ASSOCIATION	4)	Applicant Address: 7 STERCULIA CRESCENT MOUNTAIN RISE PIETERMARITZBURG 3201			
5)	Existing Licence Holder: D MOODLEY ID NO. 7206275206080	6)	Existing Licence Holder Address: 7 STERCURA CRESENT MOUNTAIN RISE KWA-ZULU NATAL 3201			
7)	Type of application: NORMAL TRANSFER	8)	Operating Licence Number: LGKZN0403001684			
9) 11)	Vehicle Type: MINIBUS Region: UMGUNGUNDLOVU	10)	1 X 13 (SEATED) + 0 (STANDING)			
12.1	22068T22068T00053108 - NORTHDALE NO.6 - KHAN ROAD TO FREEDO	DALE NO.6 – KHAN ROAD TO FREEDOM SQUARE TERMINAL				
	FROM: REGINA / SPRINGVALE – IN REGINA (KPR0030) TO FREEDOM SQUARE TERMINAL NO2-OFF CHURCH (KPC0001).					
	FROM: REGINA, KHAN, CHOTA MOTALA (OLD GREYTOWN), BHAMBATHA (GREYTOWN), CHURCH.					
	OUTBOUND: FROM FREEDOM SQUARE TERMINAL NO2 -OFF CHURCH	(KPC0001) TO	D MARS/PLUTO (KPR0016).			
	FROM: OLD MARKET, LANGALIBALELE LONGMARKET), MURPHY, CHURCH, BHAMBATHA (GREYTOWN), CHOTA MOTALA (OLD GREYTOWN), KHAN, REGINA.					
	ALTRNATIVE ROUTINGS					
	OUTBOUND					
	A. CHURCH, NEW GREYTOWN, ROAD, OLD GREYTOWN.					
	RESTRICTIONS					
	ONLY OFF-LOADING OF PASSENGERS PERMITTED ALONG GREYTOWN ROAD FROM MANCHESTER ROAD TO OLD GREYTOWN ROAD, AND IN OHRTMANN ROAD FROM MANNING AVENUE TO ECHO ROAD. ALONG THIS SECTION OF THE ROUTE, THE LOADING OF PASSENGERS IS NOT PERMITTED. SPECIAL ROUTES: AGNES AKBAR ALLANDALE: KHAN – OLD GREYTOWN					
	AURORA BAIJOO: ALLANDALE – OLD GREYTOWN BOSHOP: CHURCH – LOOP EAST: CHURCH –LOOP EAST: LONGMARKET – CHURCH FAILSWORTH FAILSWORTH FIRWOOD: KHAN – NEHRU					
	KHAN: ALLANDALE – OLD GREYTOWN LONGMARKET: MURPH EAST MAINNING: EAST - ORTHMANN MATTISON: HKAN OLD GREYTOWN NAIDOO: KHAN – OLD GREYTOWN NEWHOLME: AGNES – TANJORE OLD GREYTOWN: MANCHESTER – NEW GREYTOWN BECINALIUAN KURD					
	REGINA; KHAN -KNOLL SHALE SPRINGVALE: KHAN - MATTISON UNION.					

1		transport		GAZETTE
2		Department:		•••==••=
1		Transport		LGKZNG28-2021-NOV
		Province of KwaZulu-Natal		REGION: ALL
1)	Application Num	nber: APP0134006	2)	Gazette Number: LGKZNG28-2021-NOV
3)	Applicant: ST M		4)	Applicant Address:
	ID NO. 48031505 Association: MT	50088 UBATUBA TAXI OWNERS L&L DISTANCE ASS.		P O BOX 3120 MTUBATUBA 3935
5)		Holder: J MNYANGO	6)	Existing Licence Holder Address:
	ID NO. 41070651	79086		P O BOX 3120 MTUBATUBA 3935
7)	Type of applicat LICENCE	ion: DECEASED TRANSFER AND NEW OPERATING	8)	Operating Licence Number: LGKZN0603000310
9)	Vehicle Type: M		10)	1 X 15 (SEATED) + 0 (STANDING)
11)	Region: UMKHA			
12.1	TO MTUBA TAXI	RANK AND RETURN (NO INTERMIEDIATE PASSENGERS TO		AXI RANK IN MTUBATUBA GO STRAIGHT ON ROAD P237 STRAIGHT IVEYED)
12.2		053395 - MTUBATUBA TO DURBAN.		
	TURN LEFT, STR CAN ONLY BE DO TURN LEFT ON U	AIGHT EMPANGENI, TURN RIGHT TO ROAD R102, PASS EM ONE) THEN JOIN M41 ROAD, PASS GATEWAY AND JOIN M4,	PANGEN PROCE	ON RIVERVIEW ROAD, TURN RIGHT ON P237 ROAD, JOIN N2 ROAD, NI, STANGER, TONGAAT, VERULAM (DROPPING OFF PASSENGERS ED STRAIGHT TO DURBAN, TURN RIGHT ON ARGYLE STREET, LICE STREET STRAIGHT TO UMNGENI, TURN LEFT, PROCEED TO SSENGERS BETWEEN THE TWO POINTS.
		O PICKING UP ALONG THE ROUTE.		
	ALTERNATIVE R	OUTE.		
	PROCEED STRA STRAIGHT TO D	IGHT ON FREEWAY, PASS MTHUNZINI TOLLGATE, MVOTI P JRBAN, JOIN ARGYLE STREET, TURN LEFT UMNGENI ROAL	LAZA, TU), PROCI	LEFT ON RIVERVIEW ROAD, TURN RIGHT ON P237 ROAD, JOIN N2, JRN LEFT ON M4 ROAD, PASS BALLITO, MHLANGA, LA LUCIA, EED LEOPARD ROAD, TURN RIGHT PROCEED TO WARWICK PROCEED ON UMNGENI ROAD, STRAIGHT TO DURBAN STATION
	ALTERNATIVE R	OUTE.		
	LEFT, PROCEED		ONGAA	I LEFT ON RIVERVIEW, TURN RIGHT ON P237 ROAD, JOIN N2, TURN I TOLLGATE PROCEED STRAIGHT, TURN LEFT ON ROAD R102, ENI ROAD, STRAIGHT TO DURBAN STATION AND RETURN.
12.3	2207442207XJ10	053397 - MTUBATUBA TO EMPANGENI.		
	N2, TURN LEFT A		2, PROC	RN LEFT ON RIVERVIEW ROAD, TURN RIGHT ON P237 ROAD, JOIN EED STRAIGHT TO EMPANGENI, TAKE TURNER ROAD, STRAIGHT) & RANK AND RETURN
12.4		0053396 - MTUBATUBA TO MANDENI		
		GENI, TURN RIGHT, JOIN ROAD R102, PASS EMPANGENI, P		I LEFT ON RIVERVIEW ROAD, TURN RIGHT ON P237 ROAD, JOIN N2, GINDLOVU, TURN RIGHT ON ROAD P459, STRAIGHT TO MANDENI
	RESTRICTION: C	NNLY DROPPING OF PASSENGERS IS ALLOWED.		
12.5		053408 - MTUBATUBATO DURBAN.		
	ROAD, TURN LEI PASSENGERS C STREET, TURN L	FT, STRAIGHT EMPANGENI, TURN RIGHT TO ROAD R102, P/ AN ONLY BE DONE) THAN JOIN M41 ROAD, PASS GATEWA	ASS EMF 7 AND JO URN RIO	T ON RIVERVIEW ROAD, TURN RIGHT ON P237 ROAD, JOIN N2 PANGENI, STANGER, TONGAAT, VERULAM (DROPPING OFF INI M4, PROCEED STRAIGHT TO DURBAN, TURN RIGHT ON ARGYLE SHT TO ALICE STREET STRAIGHT TO UMNGENI, TURN LEFT, MMEDIATE PASSENGERS BETWEEN THE TWO POINTS.
	RESTRICTIONS:	NO PICKING UP ALONG THE ROUTE.		
	ALTERNATIVE R	OUTE.		
	PROCEED STRA STRAIGHT TO D	IGHT ON FREEWAY, PASS MTHUNZINI TOLLGATE, MVOTI P JRBAN, JOIN ARGYLE STREET, TURN LEFT UMNGENI ROAI	LAZA, TU), PROCI	LEFT ON RIVERVIEW ROAD, TURN RIGHT ON P237 ROAD, JOIN N2, JRN LEFT ON M4 ROAD, PASS BALLITO, MHLANGA, LALUCIA, EED LEOPARD ROAD, TURN RIGHT PROCEED TO WARWICK PROCEED ON UMNGENI ROAD, STRAIGHT TO DURBAN STATION
	ALTERNATIVE R	OUTE.		
	LEFT, PROCEED		ONGATH	I LEFT ON RIVERVIEW, TURN RIGHT ON P237 ROAD, JOIN N2, TURN HI TOLLGATE PROCEED STRAIGHT, TURN LEFT ON ROAD R102, ENI ROAD, STRAIGHT TO DURBAN STATION AND RETURN.
		G OF PASSENGERS IS ALLOWED.	-	
12.6		0053398 - MTUBATUBA TO RICHARDS BAY		
	FROM APPROVE		FET ON	RIVERVIEW ROAD, TURN RIGHT ON P237 ROAD, JOIN N2, TURN

	I The second second	transport Department: Transport Province of KwaZulu-Nata l		GAZETTE LGKZNG28-2021-NOV REGION: ALL
12.7	FROM APPROVED RIGHT ON RIVERV		5/1, PASS HLABISA, NO PICKING UP ANDDF	TUBA TAXI RANK, JOIN INYATHI ROAD, TURN ROPPING OFF OF PASSENGERS, PROCEED
12.8	2207442207440005 FROM APPROVED BUTHELEZI, HLAZ, KHULEKANI STOR SEBENZANATHI TI EMKHUHLWINI, CF	33418 - NTONDWENI TAXI RANK TO MTUBA TAXI RANK NTONDWENI TO APPROVED ANE, SIKOTHINI STORE, NDIMANDE HIGH E, NDIMANDE BRIDGE, SEBENZANATHI TE EA ROOM, MANZAMNANDI SCHOOL, MBON	TUBA TAXI RANK. "AXI RANK IN MTUBTUBA PASS ZAMANI ST SCHOOL, WOZA STORE, EMBONGOLWENI. A ROOM, MANZAMNANDI SCHOOL, KHULE IGWENI SCHOOL, BHEKUMUSA CHURCH , V2 ROAD AND TURN RIGHT AT KWASQUME	ORE ON ROAD D495, DUMA SCHOOL, MEYIWA, AND KOIN RAOD D1913 TURN RIGHT PASS KANI STORE , NDIMANDE BRIDGE, QEDUMONA STORE, EZAGILENI, EMGANWINI BE INTERSECTION THEN LEFT AT NKODIBE
12.9	FROM APPROVED TANK, ETHEMPELI SCHOOL,MADANIS 1, GO STRAIGHT T	INI, KWAMTHOLO SCHOOL, NIJIKIJELA, MP	JKANE, GWABALANDA, DUTCH CHURCH, F WENI, MGINIDI TEA ROOM, LINDOKUHLE S	SHINI ON ROAD D856 VIA MVUTSHINI DEEP ILAZANE, THULASIBONE HIGH TOREMSIZI LP SCHOOL THEN JOIN ROAD P235 –
12.10	FROM APPROVED EMPANGENI, JOIN	TAXI RANK IN NKUNDUSI, JOIN ROAD D19	92 TO APPROVED TAXI RANK IN MTUBATU	JBA, PASS NKUNDUSI, QAKWINI, MFEKAYI, JLANE, TURN RIGHT ON JOHN ROSS HIGHWAY,
12.11	FROM APPROVED			SI, THABETHE STORE, ESIBHAYI, TURN LEFT ON K AND RETURN.
12.12	FROM APPROVED	JRN LEFT ON RIVERVIEW ROAD, THEN TU		ROM MTUBATUBA TAXI RANK, TURN LEFT ON N2 ROAD PASS FOUR OF US, MKHONZA, ON ON PICK UP AND DROP PASSENGERS.
12.13	2100DX220744100	53420 - FROM MTUBATUBA TAXI RANK TO I TAXI RANK IN MTUBATUBA TO APPROVEI	MKHUZE TAXI RANK.	N ROSS HIGHWAY JOIN P237 ROAD AND JOIN
12.14	FROM APPROVED	53406 - VULAMEHLO TAXI RANK TO MTUBA 1 TAXI RANK IN VULAMEHLO, PASS EMALA JBATUBA TAXI RANK AND RETURN.		ZINGQAWENI, KWANSISANDE JOIN ROAD P235,
12.15	FROM APPROVED	53405 - RIVERVIEW TAXI RANK TO MTUBAT 1 TAXI RANK IN RIVERVIEW TO APPROVED TO MTUBATUBA TAXI RANK AND RETURN	TAXI RANK IN MTUBATUBA, PROCEED ON	RIVERVIEW ROAD, PASS MTUBATUBA PRIMARY
12.16	FROM APPROVED KWASHANDU STO US SERVICE STAT TAXI RANK AND R ALTERNATIVE RO	IRE, JOIN ROAD P484, VIA SWELIHLE STOF TION, CROSS N2 ROAD, JOIN P237, TURN L ETURN. UTE	AXI RANK IN MTUBATUBA, PASS BONGAN IE, ESIGQOKWENI, NKOMBOSE, MNYAKAZI EFT ON RIVERVIEW ROAD, TURN RIGHT O	I STORE, DUTCH REFORM CHURCH, I, MDUNGE BUTCHERY, EMNGAMAZINI, FOUR OF N INYATHI ROAD, STRAIGHT TO MTUBATUBA AD VIA MYAKAZA, NKOMBOSE, BHOBOZA,
12.17	CROSS N2 AND JC JOHNROSS HIGHV 2207442207440005 FROM APPROVED	DIN ROAD P237 TURN LEFT ON RIVERVIEW WAY AND GO STRAIGHT TO MTUBATUBA T 53403 - SOMKHELE TAXI RANK TO MTUBAT I TAXI RANK IN SOMKHELE TO APPROVED NKWALINI, MDOLOMBA, NINELA MANYAM	ROAD AND TURN RIGHT TO JOIN INYATHI AXI RANK AND RETURN. UBA TAXI RANK. TAXI RANK IN MTUBATUBA, PROCEED STF	
12.18	FROM APPROVED PASS MPUKUNYO			IIBINI, PROCEED STRAIGHT ON P235/1, AND UBA TAXI RANK.
	FROM APPROVED HIGHWAY, JOIN R JOINING P453, ST	TAXI RANK IN MTUBATUBA TO APPROVED OAD P327, TURN LEFT JOINING RIVERVIEV RAIGHT TO HLUHLUWE TAXI RANK AND RE	V ROAD, TURN RIGHT AND PROCEED STR/ TURN.	TUBA TAXI RANK, STRAIGHT TO JOHN ROSS AIGHT JOINING N2 ROAD, PROCEED STRAIGHT
12.20	FROM APPROVED KWANQIMULANE,		/ED TAXI RANK IN MTUBATUBA, PASS MDI ANGENEHLATHINI, KWAMKHONO, GO STR	UNGANDLOVU, ZAMOKUHLE BAR, RAIGHT AND TURN LEFT TO JOIN ROAD P235/1,
12.21	2207442207440005 FROM APPROVED	53422 - 26. FROM TAXI RANK IN SHIKISHEL	A TO MTUBATUBA TAXI RANK.	BE STORE, TURN RIGHT ON N2 ROAD, PASS D RETURN.

CONTINUES ON PAGE 130 OF BOOK 2

Printed by and obtainable from the Government Printer, Bosman Street, Private Bag X85, Pretoria, 0001. Contact Centre Tel: 012-748 6200. eMail: info.egazette@gpw.gov.za Publications: Tel: (012) 748 6053, 748 6061, 748 6065

This gazette is also available free online at www.gpwonline.co.za



KwaZulu-Natal Province KwaZulu-Natal Provinsie

ISIFUNDAZWE SAKWAZULU-NATALI

Provincial Gazette • Provinsiale Koerant • Igazethi Yesifundazwe

(Registered at the post office as a newspaper) • (As 'n nuusblad by die poskantoor geregistreer) (Irejistiwee njengephephandaba eposihhovisi)


Vol: 15

submitted for publication purposes

PIETERMARITZBURG 9 DECEMBER 2021 9 DESEMBER 2021

No: 2349

PART 2 OF 2



a





LGKZNG28-2021-NOV

REGION: ALL

12.22	220/44220/4400033423 - 2/. FROM APPROVED TAXI RAINE IN MAZALA TO APPROVED TAXI RAINE IN MITUDATODA.				
	FROM APPROVED TAXI RANK IN MAZALA TO APPROVED TAXI RANK IN MTUBATUBA, PASS MQELANEMARKET, JOIN N2 ROAD, TURN RIGHT, PASS EMASUNDWINI, MONDI STRAIGHT, TURN LEFT AT NKODIBE INTERSECTION, JOIN ROAD P235/1 HEADING TO MTUBATUBA TAXI RANK AND RETURN.				
12.23	22074422074420053424 - 28. FROM APPROVED TAXI RANK IN OGENGELE TO APPROVED TAXI RANK IN MTUBATUBA.				
	FROM APPROVED TAXI RANK IN OGENGELE TO APPROVED TAXI RANK IN MTUBATUBA, PASS ENKASENI, MDLETSHE, MGEZA, THANDANANI STORE, PHUMLANI, SOLOMDONI, MTHETHWA, SIBHAYI STORE, NDLAZI, JOIN ROAD P231/1, PROCEED STRAIGHT TO MTUBATUBA TAX RANK AND RETURN.				
12.24	22074422074400053399 - MTUBATUBA TO HLABISA				
	FROM APPROVED TAXI RANK IN MTUBATUBA TO APPROVED TAXI RANK IN HLABISA, FROM MTUBA TAXI RANK GO STRAIGHT, JOIN JOHN ROSS HIGHWAY, TURN LEFT JOIN ROAD P237,TURN RIGHT, JOIN ROAD P235-1, PROCEED STRAIGHT TO HLABISA AND RETURN.				

		transport Department: Transport Province of KwaZulu-Natal		GAZETTE LGKZNG28-2021-NOV REGION: ALL
1)	Application Nu	mber: APP0134007	2)	Gazette Number: LGKZNG28-2021-NOV
3)	Applicant: ST M ID NO. 4803150	INYANGO	4)	Applicant Address: P O BOX 3120 MTUBATUBA 3935
5)	Existing Licenc ID NO. 4107065	e Holder: J MNYANGO 179086	6)	Existing Licence Holder Address: P O BOX 3120 MTUBATUBA 3935
7)	Type of applica LICENCE	tion: DECEASED TRANSFER AND NEW OPERATING	8)	Operating Licence Number: LGKZN0603000325
9)	Vehicle Type: N	IINIBUS	10)	1 X 15 (SEATED) + 0 (STANDING)
11)	Region: UMKHA	ANYAKUDE		
12.1	TO MTUBA TAX	I RANK AND RETURN (NO INTERMIEDIATE PASSENGERS TO	DVED TA	AXI RANK IN MTUBATUBA GO STRAIGHT ON ROAD P237 STRAIGHT IVEYED)
12.2	2207442206LS1	0053395 - MTUBATUBA TO DURBAN.		
	TURN LEFT, ST CAN ONLY BE D TURN LEFT ON	RAIGHT EMPANGENI, TURN RIGHT TO ROAD R102, PASS EMI DONE) THEN JOIN M41 ROAD, PASS GATEWAY AND JOIN M4,	PANGEN PROCE	ON RIVERVIEW ROAD, TURN RIGHT ON P237 ROAD, JOIN N2 ROAD, II, STANGER, TONGAAT, VERULAM (DROPPING OFF PASSENGERS ED STRAIGHT TO DURBAN, TURN RIGHT ON ARGYLE STREET, LCE STREET STRAIGHT TO UMNGENI, TURN LEFT, PROCEED TO SSENGERS BETWEEN THE TWO POINTS.
	RESTRICTION-N	NO PICKING UP ALONG THE ROUTE.		
	PROCEED STRA	AIGHT ON FREEWAY, PASS MTHUNZINI TOLLGATE, MVOTI PL DURBAN, JOIN ARGYLE STREET, TURN LEFT UMNGENI ROAD	AZA, TU	LEFT ON RIVERVIEW ROAD, TURN RIGHT ON P237 ROAD, JOIN N2, JRN LEFT ON M4 ROAD, PASS BALLITO, MHLANGA, LA LUCIA, EED LEOPARD ROAD, TURN RIGHT PROCEED TO WARWICK PROCEED ON UMNGENI ROAD, STRAIGHT TO DURBAN STATION
	ALTERNATIVE F	ROUTE.		
	LEFT, PROCEEI		ONGAA"	I LEFT ON RIVERVIEW, TURN RIGHT ON P237 ROAD, JOIN N2, TURN I TOLLGATE PROCEED STRAIGHT, TURN LEFT ON ROAD R102, ENI ROAD, STRAIGHT TO DURBAN STATION AND RETURN.
12.3	2207442207XJ10	0053397 - MTUBATUBA TO EMPANGENI.		
	N2, TURN LEFT		2, PROC	RN LEFT ON RIVERVIEW ROAD, TURN RIGHT ON P237 ROAD, JOIN EED STRAIGHT TO EMPANGENI, TAKE TURNER ROAD, STRAIGHT A-RANK AND RETURN.
12.4	2207442209QU1	0053396 - MTUBATUBA TO MANDENI		
	FROM APPROV BEFORE EMPAI TAXI RANK AND	NGENI, TURN RIGHT, JOIN ROAD R102, PASS EMPANGENI, PA	D, TURN ASS GIN	I LEFT ON RIVERVIEW ROAD, TURN RIGHT ON P237 ROAD, JOIN N2, GINDLOVU, TURN RIGHT ON ROAD P459, STRAIGHT TO MANDENI
	RESTRICTION:	ONLY DROPPING OF PASSENGERS IS ALLOWED.		
12.5	22074420018410	0053408 - MTUBATUBATO DURBAN.		
	ROAD, TURN LE PASSENGERS (STREET, TURN	EFT, STRAIGHT EMPANGENI, TURN RIGHT TO ROAD R102, PA	AND JO	DIN M4, PROCEED STRAIGHT TO DURBAN, TURN RIGHT ON ARGYLE SHT TO ALICE STREET STRAIGHT TO UMNGENI, TURN LEFT,
	RESTRICTIONS	: NO PICKING UP ALONG THE ROUTE.		
	ALTERNATIVE F	ROUTE.		
	PROCEED STRA	AIGHT ON FREEWAY, PASS MTHUNZINI TOLLGATE, MVOTI PL DURBAN, JOIN ARGYLE STREET, TURN LEFT UMNGENI ROAD	AZA, TU	
	ALTERNATIVE F	ROUTE.		
	LEFT, PROCEEI		ONGATH	I LEFT ON RIVERVIEW, TURN RIGHT ON P237 ROAD, JOIN N2, TURN HI TOLLGATE PROCEED STRAIGHT, TURN LEFT ON ROAD R102, ENI ROAD, STRAIGHT TO DURBAN STATION AND RETURN.
	ONLY DROPPIN	IG OF PASSENGERS IS ALLOWED.		
12.6	2207442207W31	0053398 - MTUBATUBA TO RICHARDS BAY		
	LEFT, PROCEEI			RIVERVIEW ROAD, TURN RIGHT ON P237 ROAD, JOIN N2, TURN AND PROCEED ON ROAD P517,CROSS N2, JOIN P231, STRAIGHT

*	transport	GAZETTE
	Transport	LGKZNG28-2021-NOV REGION: ALL
	Province of KwaZulu-Natal	REGION: ALL
12.7	22074422076I10053400 - MTUBATUBA TO NONGOMA.	
		AXI RANK IN NONGOMA, FROM MTUBATUBA TAXI RANK, JOIN INYATHI ROAD, TURN PASS HLABISA, NO PICKING UP ANDDROPPING OFF OF PASSENGERS, PROCEED IA TAXI RANK AND RETURN.
12.8	22074422074400053418 - NTONDWENI TAXI RANK TO MTUBATU	
	BUTHELEZI, HLAZANE, SIKOTHINI STORE, NDIMANDE HIGH SC KHULEKANI STORE, NDIMANDE BRIDGE, SEBENZANATHI TEA R SEBENZANATHI TEA ROOM, MANZAMNANDI SCHOOL, MBONGV	(I RANK IN MTUBTUBA PASS ZAMANI STORE ON ROAD D495, DUMA SCHOOL, MEYIWA, HOOL, WOZA STORE, EMBONGOLWENI AND KOIN RAOD D1913 TURN RIGHT PASS KOOM, MANZAMNANDI SCHOOL, KHULEKANI STORE, NDIMANDE BRIDGE, VENI SCHOOL, BHEKUMUSA CHURCH, QEDUMONA STORE, EZAGILENI, EMGANWINI ROAD AND TURN RIGHT AT KWASQUMBE INTERSECTION THEN LEFT AT NKODIBE TAXI RANK.
12.9	2207TM22074410053419 - HLUHLUWE DAM.	
	TANK, ETHEMPELINI, KWAMTHOLO SCHOOL, NIJIKIJELA, MPUKA	ED TAXI RANK IN MTUBATUBA VIAMVUTSHINI ON ROAD D856 VIA MVUTSHINI DEEP ANE, GWABALANDA, DUTCH CHURCH, HLAZANE, THULASIBONE HIGH NI, MGINIDI TEA ROOM, LINDOKUHLE STOREMSIZI LP SCHOOL THEN JOIN ROAD P235 –
12.10	22074422074400053411 - FROM TAXI RANK IN NKUNDUSI TO MT	UBATUBA TAXI RANK.
		TO APPROVED TAXI RANK IN MTUBATUBA, PASS NKUNDUSI, QAKWINI, MFEKAYI, AND TURN LEFT ON ROAD P237, NQIMULANE, TURN RIGHT ON JOHN ROSS HIGHWAY,
12.11	22074422074400053410 - FROM TAXI RANK IN BHEKUZULU TO N	NTUBATUBA TAXI RANK.
	FROM APPROVED TAXI RANK IN BHEKUZULU TO APPROVED TA ROAD P235-1 VIA KWANINELA MANYAMFU, THANDANANI STORE	AXI RANK IN MTUBATUBA, PASS ENKOSI, THABETHE STORE, ESIBHAYI, TURN LEFT ON E, STRAIGHT TO MTUBATUBA TAXI RANK AND RETURN.
12.12	22074422074400053407 - KWAMSANE TAXI RANK TO MTUBATU	BA TAXI RANK
	INYATHI ROAD, TURN LEFT ON RIVERVIEW ROAD, THEN TURN	AXI RANK IN KWAMSANE TOWNSHIP FROM MTUBATUBA TAXI RANK, TURN LEFT ON RIGHT ON ROAD P237, TURN LEFT ON N2 ROAD PASS FOUR OF US, MKHONZA, AXI RANK AND RETURN NO RESTRICTION ON PICK UP AND DROP PASSENGERS.
12.13	2100DX22074410053420 - FROM MTUBATUBA TAXI RANK TO M	KHUZE TAXI RANK.
		AXI RANK IN MKHUZE TURN INTO JOHN ROSS HIGHWAY JOIN P237 ROAD AND JOIN AD P234. PROCEED STRAIGHT TO MKHUZE TAXI RANK AND RETURN.
12.14	22074422074400053406 - VULAMEHLO TAXI RANK TO MTUBATU	BA TAXI RANK.
	FROM APPROVED TAXI RANK IN VULAMEHLO, PASS EMALAND/ STRAIGHT TO MTUBATUBA TAXI RANK AND RETURN.	A H.P.SCHOOL, EMAJUBENI, BHEKANI EZINGQAWENI, KWANSISANDE JOIN ROAD P235,
12.15	22074422074400053405 - RIVERVIEW TAXI RANK TO MTUBATUB	A TAXI RANK.
	FROM APPROVED TAXI RANK IN RIVERVIEW TO APPROVED TA SCHOOL, DIRECT TO MTUBATUBA TAXI RANK AND RETURN.	XI RANK IN MTUBATUBA, PROCEED ON RIVERVIEW ROAD, PASS MTUBATUBA PRIMARY
12.16	22074422074400053404 - PHAPHASI TAXI RANK TO MTUBATUBA	TAXI RANK.
	KWASHANDU STORE, JOIN ROAD P484, VIA SWELIHLE STORE,	I RANK IN MTUBATUBA, PASS BONGANI STORE, DUTCH REFORM CHURCH, ESIGQOKWENI, NKOMBOSE, MNYAKAZI, MDUNGE BUTCHERY, EMNGAMAZINI, FOUR OF I ON RIVERVIEW ROAD, TURN RIGHT ON INYATHI ROAD, STRAIGHT TO MTUBATUBA
	ALTERNATIVE ROUTE	
		I RANK IN MTUBATUBA. FROM P484 ROAD VIA MYAKAZA, NKOMBOSE, BHOBOZA, DAD AND TURN RIGHT TO JOIN INYATHI ROAD, AND TURN RIGHT AGAIN TO JOIN I RANK AND RETURN.
12.17	22074422074400053403 - SOMKHELE TAXI RANK TO MTUBATUB	A TAXI RANK.
		XI RANK IN MTUBATUBA, PROCEED STRAIGHT TO ROAD P235/1, PASS MGWAZENI THANDANANI STORE, ZAKHE BOTTLE STORE, MASUKU DIRECT TO MTUBATUBA TAXI
12.18	22074422074400053402 - 8. FROM KWAMAZIBUKO TAXI RANK TO	D MTUBATUBA TAXI RANK.
	FROM APPROVED TAXI RANK IN KWAMAZIBUKO TO APPROVEL PASS MPUKUNYONI, MADIDA, EKUPHELENI, NKODIBE N2 INTEF) TAXI RANK IN MTUBATUBA, PASS ECHIBINI, PROCEED STRAIGHT ON P235/1, AND RSECTION, ESKOM DIRECT TO MTUBATUBA TAXI RANK.
12.19	2207442207TM10053401 - 7. MTUBATUBA TO HLUHLUWE.	
		AXI RANK IN HLUHLUWE, FROM MTUBATUBA TAXI RANK, STRAIGHT TO JOHN ROSS (OAD, TURN RIGHT AND PROCEED STRAIGHT JOINING N2 ROAD, PROCEED STRAIGHT JRN.
12.20	22074422074400053421 - 25. FROM TAXI RANK IN BHEKAMANDL	
		D TAXI RANK IN MTUBATUBA, PASS MDUNGANDLOVU, ZAMOKUHLE BAR, IGENEHLATHINI, KWAMKHONO, GO STRAIGHT AND TURN LEFT TO JOIN ROAD P235/1, AND RETURN.
12.21	22074422074400053422 - 26. FROM TAXI RANK IN SHIKISHELA T	O MTUBATUBA TAXI RANK.
	FROM APPROVED TAXI RANK IN SHIKISHELA TO APPROVED TA KWAMADABULI, SPHONGO, TURN LEFT TO JOIN ROAD P235/1,	XI RANK IN MTUBATUBA, PASS SQUMBE STORE, TURN RIGHT ON N2 ROAD, PASS DIRECT TO MTUBATUBA TAXI RANK AND RETURN.

		transport Department: Transport Province of KwaZulu-Natal
12.22	220744220744000	53423 - 27. FROM APPROVED TAXI RANK IN MAZALA TO
) TAXI RANK IN MAZALA TO APPROVED TAXI RANK IN M IONDI STRAIGHT, TURN LEFT AT NKODIBE INTERSECTIO



LGKZNG28-2021-NOV

12	Statistics - Statis	Province of KwaZulu-Natal	REGION: ALL
	220744220744000	053423 - 27. FROM APPROVED TAXI RANK IN MAZALA TO APPROVED TAXI RANK IN MTUE	BATUBA.
		ED TAXI RANK IN MAZALA TO APPROVED TAXI RANK IN MTUBATUBA, PASS MQELANEMAI MONDI STRAIGHT, TURN LEFT AT NKODIBE INTERSECTION, JOIN ROAD P235/1 HEADING	
	220744220744000	053424 - 28. FROM APPROVED TAXI RANK IN OGENGELE TO APPROVED TAXI RANK IN M	TUBATUBA.
		ED TAXI RANK IN OGENGELE TO APPROVED TAXI RANK IN MTUBATUBA, PASS ENKASENI OMDONI, MTHETHWA, SIBHAYI STORE, NDLAZI, JOIN ROAD P231/1, PROCEED STRAIGHT	

12.24 22074422074400053399 - MTUBATUBA TO HLABISA

12.23

FROM APPROVED TAXI RANK IN MTUBATUBA TO APPROVED TAXI RANK IN HLABISA, FROM MTUBA TAXI RANK GO STRAIGHT, JOIN JOHN ROSS HIGHWAY, TURN LEFT JOIN ROAD P237,TURN RIGHT, JOIN ROAD P235-1, PROCEED STRAIGHT TO HLABISA AND RETURN.

		transport Department: Transport Province of KwaZulu-Natal		GAZETTE LGKZNG28-2021-NOV REGION: ALL
1)	Application Nun	nber: APP0128567	2)	Gazette Number: LGKZNG28-2021-NOV
3)	Applicant: BJ M ID NO. 62051755 Association: ING		4)	Applicant Address: PO BOX 41 INGWAVUMA KWAZULU NATAL
5)	Existing Licence ID NO. NOT APP	9 Holder: NOT APPLICABLE PLICABLE	6)	3968 Existing Licence Holder Address: NOT APPLICABLE
7)	Type of applicat	ion: ADD AUTHORISATIONS/ROUTES	8)	Operating Licence Number: LGKZN0603000687
9) 11)	Vehicle Type: M Region: UMKHA		10)	1 X 15 (SEATED) + 0 (STANDING)
12.1	FROM BHAMBAN			NI TURN LEFT TO N2 PASS HLUHLUWE, PASS MTUBATUBA AND ND RETURN BACK USING THE SAME ROUTE WITH PASSENGERS.
12.2	KZPRERC2722844 - BHAMBANANA TO JOHANNESBURG FROM BHAMBANANA TAXI RANK TO JOHANNESBURG TURN LEFT INTO P522/1 PASS NKONKONI TURN RIGHT TO N2, PASS PONGOLA PASS PIET RETIEF, TURN RIGHT INTO N17 PASS ERMELO VIA TRICHARD VIA BETHAL N17 VIA KINROSS ALENDRA AND SPRINGS. TURN LEFT TO RISSIK TURN RIGHT DE VILLIERS TO PARK CITY IN JOHANNESBURG OR TURN TO JOE SLOVO TURN LEFT TO WOLMARANS AND TURN LEFT TO HARRISON TO DE VILLIERS TO PARK CITY IN JOHANNESBURG. RETURN BACK SAME ROUTE.			
12.3	FROM BHAMBAN			URN LEFT N2 TURN LEFT 4 KM HLUHLUWE VIA RETURN SAME TURN LEFT TO R102 YMCA RANK RETURN BACK USING SAME

2		transport Department: Transport Province of KwaZulu-Natal		GAZETTE LGKZNG28-2021-NOV REGION: ALL	
1)	Application Nur	nber: APP0128128	2)	Gazette Number: LGKZNG28-2021-NOV	
3)	Applicant: TH M ID NO. 48062656 Association: RIG		4)	Applicant Address: 32 273 UMGENI ROAD DURBAN 4001	
5)	Existing Licence ID NO. NOT APP	e Holder: NOT APPLICABLE PLICABLE	6)	Existing Licence Holder Address: NOT APPLICABLE	
7)	Type of applicat	tion: ADD AUTHORISATIONS/ROUTES	8)	Operating Licence Number: LGKZN0703000653	
9)	Vehicle Type: M	INIBUS	-, 10)	1 X 15 (SEATED) + 0 (STANDING)	
11)	Region: UTHUN	GULU	,		
12.1	2.1 KZNNRCBC601NS121601 - From Richards bay Taxi rank join In Kruger rand pass robot crossing Bullion Boulevard at the robot turn left joining premium Promenade pass robot proceed and turn left on the robot and joining East central arterial proceed pass robot and on the robot turn right joining Koninga road proceed pass robot and pass 4 way stop proceed enter Agri-Village enter unit 1,2,3,4,5 and 6 drop offload passengers and load passengers then return back. Alternatively, with Koninga road pass 3 way stop proceed on the 3 way stop turn right joining Kruger Rand and turn left enter the taxi rank and load.				
12.2	FROM RICHARD GULDENGRACH	OL98609 - RICHARDSBAY TO ALTON S BAY TAXI ASSOCIATION JOIN KRUGER RAND TURN LE I AND PROCEED TO ALTON TURN RIGHT JOINING CHAL ND RETURN BACK ON THE SAME ROUTE TO RICHARDS	K LINE AND	BULLION BOULEVARD ON THE ROBOT TURN RIGHT JOINING TURN RIGHT JOINING GELEIRGANG OFFLOAD AND LOAD NK.	
12.3	FROM RICHARD RIGHT TO JOIN		OT TURN RIG	CHT JOINING BULLION BOULEVARD PROCEED TO R34 THEN TURN TERCHANGE BUSINESS PARK OFFLOAD AND LOAD PASSENGERS	
12.4	FROM RICHARD CENTRAL ARTE NONGOMA AND CIRCLE BEFORE	RI AL AND PROCEED OVER THE BRIDGE TURN RIGHT EN TURN LEFT JOINING R6B PROCEED AND PASS GAME RI	Í TURN LEFT NTER N2 PRO ESERVE EN LE TURN LEI	JOINING BULLION BOULEVARD TURN LEFT JOINING NORTH OCEED PASS MTUBATUBA AND TAKE OFF RAMP HLABISA AND TER CIRCLE TURN LEFT PROCEED ON R6B TO NONGOMA ENTER FT PROCEED ON R68 TO NONGOMA AND ENTER TAXI RANK	
12.5	K2NPR320008820L98593 - RICHARDSBAY TO KWANGWANASE/MANGUZI FROM RICHARDS TAXI RANK ENTER KRUGER RAND ON THE ROBOT TURN LEFT JOINING BULLION BOULEVARD TURN LEFT JOINING NORTH CENTRAL ARTERIAL AND PROCEED OVER THE BRIDGE TO NSLENI, TURN RIGHT JOIN N2 PROCEED WITH N2 AND TAKE HLUHLUWE OFF RAMP TURN RIGHT JOIN R22 PROCEED TO HLUHLUWE PASS FIRST, SECOND AND THIRD AND THE FORTH CIRCLE TURN LEFT PROCEED AND TURN RIGHT CROSS RATLWAY LINE AND PROCEED WITH R22 ENTER CIRCLE BEFORE MBAZWANA AND PROCEED PASS MBAZWANA ENTER ANOTHER CIRCLE AND PROCEED PASS PHELANDABA, ENTER CIRCLE PROCEED AND ENTER THE SECOND CIRCLE AND THEN PROCEED TO MANGUZI OFFLOAD AND LOAD PASSENGERS AND RETURN BACK ON THE SAME ROUTE TO RICHARDS BAY				
12.6	FROM RICHARD CENTRAL ARTE ENTER ERMELC JOUBERT STRE GOSFORTH PLA RAILWAY STREE	RIAL AND PROCEED OVER THE BRIDGE TURN ENTER N. ON VOORTREKKER STREET ON THE ROBOT TURN RIG ET PROCEED ON N17 PROCEED PASS ERMELO PLAZA A ZA, KEEP LEFT AND TAKE N3 GERMISTON AND PRETOR ET TURN LEFT ENTER GERMISTON TAXI RANK PROCEEL YARK ROAD THEN TURN LEFT JOIN RANK ROAD AND PR	2 PROCEED HT JOINING ND PROCEE RIA PROCEEL D OFFLOAD	ING BULLION BOULEVARD AND TURN LEFT JOINING NORTH PASS PONGOLA PROCEED ON N2 PASS PIET RETIEF TO ERMELO, CHURCH STREET ON THE THIRD ROBOT TURN LEFT JOIN ED ON N17 PASS LEANDRA PLAZA AND PROCEED ON N17 PASS O ON M2 GERMISTON JOIN JACK STREET AND TURN RIGHT ON AND LOAD PASSENGERS ON GERMISTON STATION 13. OUT FROM I JACK STREET THEN BACK ON THE SAME ROUTE TO RICHARDS	

		transport Department: Transport Province of KwaZulu-Natal		GAZETTE LGKZNG28-2021-NOV REGION: ALL
1)	Application Num	ber: APP0126162	2)	Gazette Number: LGKZNG28-2021-NOV
3)	Applicant: JP Mk ID NO. 600529074 Association: RIC		4)	Applicant Address: P O BOX 1358 RICHARDS BAY
5)	Existing Licence ID NO. NOT APPI	Holder: NOT APPLICABLE ICABLE	6)	3900 Existing Licence Holder Address: NOT APPLICABLE
7)	Type of applicati	on: ADD AUTHORISATIONS/ROUTES	8)	Operating Licence Number: LGKZN0703001356
9)	Vehicle Type: MI	NIBUS	10)	1 X 13 (SEATED) + 0 (STANDING)
11)	Region: UTHUNG	GULU		
12.2	and pass 4 way sto road pass 3 way st Boulevard proceed K2NPR32000882C FROM RICHARDS GULDENGRACHT PASSENGERS AN	pp proceed enter Agri-Village enter unit 1,2,3,4,5 and 6 dr iop proceed on the 3 way stop turn right joining via Verber 1 at the robot turn right joining Kruger Rand and turn left er DL98609 - RICHARDSBAY TO ALTON BAY TAXI ASSOCIATION JOIN KRUGER RAND TURN AND PROCEED TO ALTON TURN RIGHT JOINING CH ID RETURN BACK ON THE SAME ROUTE TO RICHARI	op offload pass na proceed pass nter the taxi ran LEFT JOINING IALK LINE AND DSBAY TAXI R	BULLION BOULEVARD ON THE ROBOT TURN RIGHT JOINING TURN RIGHT JOINING GELEIRGANG OFFLOAD AND LOAD
12.3	FROM RICHARDS RIGHT TO JOIN J		BOT TURN RIG	GHT JOINING BULLION BOULEVARD PROCEED TO R34 THEN TURN ITERCHANGE BUSINESS PARK OFFLOAD AND LOAD PASSENGERS
12.4	FROM RICHARDS CENTRAL ARTER NONGOMA AND T CIRCLE BEFORE	I AL AND PROCEED OVER THE BRIDGE TURN RIGHT	BOT TURN LEF ENTER N2 PR RESERVE EN RCLE TURN LE	T JOINING BULLION BOULEVARD TURN LEFT JOINING NORTH OCEED PASS MTUBATUBA AND TAKE OFF RAMP HLABISA AND TER CIRCLE TURN LEFT PROCEED ON R6B TO NONGOMA ENTER FT PROCEED ON R68 TO NONGOMA AND ENTER TAXI RANK
12.5	FROM RICHARDS ARTERIAL AND P JOIN R22 PROCE RATLWAY LINE A PROCEED PASS	ROCEED OVER THE BRIDGE TO NSELENI, TURN RIG ED TO HLUHLUWE PASS FIRST, SECOND AND THIRE ND PROCEED WITH R22 ENTER CIRCLE BEFORE MB	TURN LEFT JO HT JOIN N2 PF AND THE FOF AZWANA AND R THE SECONI	INING BULLION BOULEVARD TURN LEFT JOINING NORTH CENTRA ROCEED WITH N2 AND TAKE HLUHLUWE OFF RAMP TURN RIGHT TH CIRCLE TURN LEFT PROCEED AND TURN RIGHT CROSS PROCEED PASS MBAZWANA ENTER ANOTHER CIRCLE AND D CIRCLE AND THEN PROCEED TO MANGUZI OFFLOAD AND LOAD
12.6	FROM RICHARDS CENTRAL ARTER ENTER ERMELO JOUBERT STREE GOSFORTH PLAZ RAILWAY STREE	IAL AND PROCEED OVER THE BRIDGE TURN ENTER ON VOORTREKKER STREET ON THE ROBOT TURN F T PROCEED ON N17 PROCEED PASS ERMELO PLAZ ZA, KEEP LEFT AND TAKE N3 GERMISTON AND PRET T TURN LEFT ENTER GERMISTON TAXI RANK PROCE	N2 PROCEED RIGHT JOINING A AND PROCE ORIA PROCEE EED OFFLOAD	IING BULLION BOULEVARD AND TURN LEFT JOINING NORTH PASS PONGOLA PROCEED ON N2 PASS PIET RETIEF TO ERMELC CHURCH STREET ON THE THIRD ROBOT TURN LEFT JOIN ED ON N17 PASS LEANDRA PLAZA AND PROCEED ON N17 PASS D ON M2 GERMISTON JOIN JACK STREET AND TURN RIGHT ON AND LOAD PASSENGERS ON GERMISTON STATION 13. OUT FROM N JACK STREET THEN BACK ON THE SAME ROUTE TO RICHARDS

		transport Department: Transport Province of KwaZulu-Natal		GAZETTE LGKZNG28-2021-NOV REGION: ALL
1)	Application Num	nber: APP0126169	2)	Gazette Number: LGKZNG28-2021-NOV
3)	Applicant: MJ Cl ID NO. 53061555 Association: A F		4)	Applicant Address: PO BOX 7495 EMPANGENI RAIL 3880
5)	Existing Licence ID NO. NOT APP	Holder: NOT APPLICABLE LICABLE	6)	Existing Licence Holder Address: NOT APPLICABLE
7)	Type of applicat	ion: ADD AUTHORISATIONS/ROUTES	8)	Operating Licence Number: LGKZN0703000388
9)	Vehicle Type: M	INIBUS	10)	1 X 14 (SEATED) + 0 (STANDING)
11)	Region: UTHUN	GULU		
12.1			RS STREET, PAF	RK CITY TAXI RANK NO.2, JOHANNESBURG DIRECT AND RETURN

		transport Department: Transport Province of KwaZulu-Natal		GAZETTE LGKZNG28-2021-NOV REGION: ALL
1)	Application Nun	nber: APP0126438	2)	Gazette Number: LGKZNG28-2021-NOV
3)	Applicant: MA B ID NO. 78070653 Association: RIG		4)	Applicant Address: P.O. BOX 10564 EMPANGENI RICHARDS BAY KWA-ZULU NATAL 3880
5)	Existing Licence ID NO. NOT APF	e Holder: NOT APPLICABLE ² LICABLE	6)	Existing Licence Holder Address: NOT APPLICABLE
7)	Type of applicat	tion: ADD AUTHORISATIONS/ROUTES	8)	Operating Licence Number: LGKZN0703000097
9)	Vehicle Type: M	INIBUS	10)	1 X 15 (SEATED) + 0 (STANDING)
11)	Region: UTHUN	GULU		
12.1	pass robot procee and pass 4 way s road pass 3 way s Boulevard procee K2NPR32000882 FROM RICHARD GULDENGRACH PASSENGERS A	ed and turn left on the robot and joining East central arteria top proceed enter Agri-Village enter unit 1,2,3,4,5 and 6 dr stop proceed on the 3 way stop turn right joining via Verber ed at the robot turn right joining Kruger Rand and turn left e OL98609 - RICHARDSBAY TO ALTON IS BAY TAXI ASSOCIATION JOIN KRUGER RAND TURN T AND PROCEED TO ALTON TURN RIGHT JOINING CH IND RETURN BACK ON THE SAME ROUTE TO RICHAR	I proceed pass r op offload pass na proceed pass nter the taxi ran LEFT JOINING IALK LINE AND DSBAY TAXI R	BULLION BOULEVARD ON THE ROBOT TURN RIGHT JOINING TURN RIGHT JOINING GELEIRGANG OFFLOAD AND LOAD
12.3	FROM RICHARD RIGHT TO JOIN		BOT TURN RIG	GHT JOINING BULLION BOULEVARD PROCEED TO R34 THEN TURN TERCHANGE BUSINESS PARK OFFLOAD AND LOAD PASSENGERS
12.4	FROM RICHARD CENTRAL ARTEI NONGOMA AND CIRCLE BEFORE	RI AL AND PROCEED OVER THE BRIDGE TURN RIGHT TURN LEFT JOINING R6B PROCEED AND PASS GAME	BOT TURN LEF ENTER N2 PR RESERVE EN RCLE TURN LE	T JOINING BULLION BOULEVARD TURN LEFT JOINING NORTH OCEED PASS MTUBATUBA AND TAKE OFF RAMP HLABISA AND TER CIRCLE TURN LEFT PROCEED ON R6B TO NONGOMA ENTER FT PROCEED ON R68 TO NONGOMA AND ENTER TAXI RANK
12.5	FROM RICHARD ARTERIAL AND I JOIN R22 PROCI RATLWAY LINE PROCEED PASS	PROCEED OVER THE BRIDGE TO NSELENI, TURN RIG EED TO HLUHLUWE PASS FIRST, SECOND AND THIRE AND PROCEED WITH R22 ENTER CIRCLE BEFORE ME	TURN LEFT JO HT JOIN N2 PR AND THE FOR AZWANA AND R THE SECONE	INING BULLION BOULEVARD TURN LEFT JOINING NORTH CENTRAI OCEED WITH N2 AND TAKE HLUHLUWE OFF RAMP TURN RIGHT TH CIRCLE TURN LEFT PROCEED AND TURN RIGHT CROSS PROCEED PASS MBAZWANA ENTER ANOTHER CIRCLE AND O CIRCLE AND THEN PROCEED TO MANGUZI OFFLOAD AND LOAD
12.6	FROM RICHARD CENTRAL ARTEL ENTER ERMELC JOUBERT STREL GOSFORTH PLA RAILWAY STREE	RIAL AND PROCEED OVER THE BRIDGE TURN ENTER I ON VOORTREKKER STREET ON THE ROBOT TURN F ET PROCEED ON N17 PROCEED PASS ERMELO PLAZ ZA, KEEP LEFT AND TAKE N3 GERMISTON AND PRET ET TURN LEFT ENTER GERMISTON TAXI RANK PROC YARK ROAD THEN TURN LEFT JOIN RANK ROAD AND	N2 PROCEED RIGHT JOINING A AND PROCEI ORIA PROCEE EED OFFLOAD	IING BULLION BOULEVARD AND TURN LEFT JOINING NORTH PASS PONGOLA PROCEED ON N2 PASS PIET RETIEF TO ERMELO, CHURCH STREET ON THE THIRD ROBOT TURN LEFT JOIN ED ON N17 PASS LEANDRA PLAZA AND PROCEED ON N17 PASS D ON M2 GERMISTON JOIN JACK STREET AND TURN RIGHT ON AND LOAD PASSENGERS ON GERMISTON STATION 13. OUT FROM I JACK STREET THEN BACK ON THE SAME ROUTE TO RICHARDS

		transport Department: Transport Province of KwaZulu-Natal		GAZETTE LGKZNG28-2021-NOV REGION: ALL
1)	Application Nun	nber: APP0126441	2)	Gazette Number: LGKZNG28-2021-NOV
3)	Applicant: MA B ID NO. 78070653 Association: RIG		4)	Applicant Address: P.O. BOX 10564 EMPANGENI RICHARDS BAY KWA-ZULU NATAL 3880
5)	Existing Licence ID NO. NOT APP	e Holder: NOT APPLICABLE PLICABLE	6)	Existing Licence Holder Address: NOT APPLICABLE
7)	Type of applicat	tion: ADD AUTHORISATIONS/ROUTES	8)	Operating Licence Number: LGKZN0703001361
ý 9)	Vehicle Type: M	INIBUS	10)	1 X 14 (SEATED) + 0 (STANDING)
11)	Region: UTHUN	GULU		
12.1	FROM RICHARD CENTRAL ARTEL NONGOMA AND CIRCLE BEFORE OFFLOAD AND L	RI AL AND PROCEED OVER THE BRIDGE TURN R TURN LEFT JOINING R6B PROCEED AND PASS & HLABISA THEN PASS HLABISA, ENTER ANOTHE .OAD PASSENGERS AND THEN RETURN BACK T	E ROBOŤ TURN LEF RIGHT ENTER N2 PR GAME RESERVE EN ER CIRCLE TURN LE O RICHARDS BAY	T JOINING BULLION BOULEVARD TURN LEFT JOINING NORTH OCEED PASS MTUBATUBA AND TAKE OFF RAMP HLABISA AND TER CIRCLE TURN LEFT PROCEED ON R6B TO NONGOMA ENTER FT PROCEED ON R68 TO NONGOMA AND ENTER TAXI RANK
12.2	FROM RICHARD ARTERIAL AND I JOIN R22 PROCI RATLWAY LINE PROCEED PASS	PROCEED OVER THE BRIDGE TO NSELENI, TURI EED TO HLUHLUWE PASS FIRST, SECOND AND T AND PROCEED WITH R22 ENTER CIRCLE BEFOR	BOT TURN LEFT JO N RIGHT JOIN N2 PF FHIRD AND THE FOF E MBAZWANA AND ENTER THE SECONI	INING BULLION BOULEVARD TURN LEFT JOINING NORTH CENTRAL OCEED WITH N2 AND TAKE HLUHLUWE OFF RAMP TURN RIGHT RTH CIRCLE TURN LEFT PROCEED AND TURN RIGHT CROSS PROCEED PASS MBAZWANA ENTER ANOTHER CIRCLE AND O CIRCLE AND THEN PROCEED TO MANGUZI OFFLOAD AND LOAD
12.3	FROM RICHARD CENTRAL ARTEL ENTER ERMELC JOUBERT STREL GOSFORTH PLA RAILWAY STREE	RIAL AND PROCEED OVER THE BRIDGE TURN EI 0 ON VOORTREKKER STREET ON THE ROBOT TU ET PROCEED ON N17 PROCEED PASS ERMELO 1 ZA, KEEP LEFT AND TAKE N3 GERMISTON AND 1 ET TURN LEFT ENTER GERMISTON TAXI RANK P ARK ROAD THEN TURN LEFT JOIN RANK ROAD.	NTER N2 PROCEED JRN RIGHT JOINING PLAZA AND PROCE PRETORIA PROCEE ROCEED OFFLOAD	ING BULLION BOULEVARD AND TURN LEFT JOINING NORTH PASS PONGOLA PROCEED ON N2 PASS PIET RETIEF TO ERMELO, CHURCH STREET ON THE THIRD ROBOT TURN LEFT JOIN ED ON N17 PASS LEANDRA PLAZA AND PROCEED ON N17 PASS D ON M2 GERMISTON JOIN JACK STREET AND TURN RIGHT ON AND LOAD PASSENGERS ON GERMISTON STATION 13. OUT FROM I JACK STREET THEN BACK ON THE SAME ROUTE TO RICHARDS
12.4	pass robot procee and pass 4 way s road pass 3 way s	ed and turn left on the robot and joining East central a top proceed enter Agri-Vi!lage enter unit 1,2,3,4,5 and	rterial proceed pass i d 6 drop offload pass /erbena proceed pass	ossing Bullion Boulevard at the robot turn left joining premium Promenade obot and on the robot turn right joining Koninga road proceed pass robot engers and load passengers then return back. Alternatively, with Koninga 3 way stop proceed pass 4 way stop proceed at the robot joining Bullion (and load.
12.5	FROM RICHARD GULDENGRACH		IG CHALK LINE AND	BULLION BOULEVARD ON THE ROBOT TURN RIGHT JOINING TURN RIGHT JOINING GELEIRGANG OFFLOAD AND LOAD ANK.
12.6	K2NPR32008820L98617 - RICHARDSBAY TO JUNCTION BUSINESS PARK FROM RICHARDSBAY TAXI RANK JOINING RRUGER RAND ON THE ROBOT TURN RIGHT JOINING BULLION BOULEVARD PROCEED TO R34 THEN TURN RIGHT TO JOIN JOHN ROSS HIGHWAY (R34), TURN RIGHT ENTER TO JOHN ROSS INTERCHANGE BUSINESS PARK OFFLOAD AND LOAD PASSENGERS AND RETURN BACK ON THE SAME ROUTE TO RICHARDSBAY			

		transport Department: Transport Province of KwaZulu-Natal		GAZETTE LGKZNG28-2021-NOV REGION: ALL
1)	Application Nun	nber: APP0125140	2)	Gazette Number: LGKZNG28-2021-NOV
3)	Applicant: NM M ID NO. 56042507 Association: RIG		4)	Applicant Address: P O BOX 1459 RICHARDS BAY 3900
5)	Existing Licence ID NO. NOT APP	a Holder: NOT APPLICABLE °LICABLE	6)	Existing Licence Holder Address: NOT APPLICABLE
7)	Type of applicat	ion: ADD AUTHORISATIONS/ROUTES	8)	Operating Licence Number: LGKZN0703000228
9)	Vehicle Type: M	INIBUS	10)	1 X 15 (SEATED) + 0 (STANDING)
11)	Region: UTHUN	GULU		
12.1	pass robot procee and pass 4 way s road pass 3 way s	ed and turn left on the robot and joining East central arterial pro top proceed enter Agri-Village enter unit 1,2,3,4,5 and 6 drop o	ceed pass r ffload passe roceed pass	ssing Bullion Boulevard at the robot turn left joining premium Promenade obot and on the robot turn right joining Koninga road proceed pass robot engers and load passengers then return back. Alternatively, with Koninga 3 way stop proceed pass 4 way stop proceed at the robot joining Bullion c and load.
12.2	FROM RICHARD GULDENGRACH		LINE AND	BULLION BOULEVARD ON THE ROBOT TURN RIGHT JOINING TURN RIGHT JOINING GELEIRGANG OFFLOAD AND LOAD NK.
12.3	FROM RICHARD RIGHT TO JOIN		T TURN RIC	GHT JOINING BULLION BOULEVARD PROCEED TO R34 THEN TURN TERCHANGE BUSINESS PARK OFFLOAD AND LOAD PASSENGERS
12.4	FROM RICHARD CENTRAL ARTEI NONGOMA AND CIRCLE BEFORE	RI AL AND PROCEED OVER THE BRIDGE TURN RIGHT EN TURN LEFT JOINING R6B PROCEED AND PASS GAME RE	TER N2 PR SERVE EN E TURN LE	T JOINING BULLION BOULEVARD TURN LEFT JOINING NORTH OCEED PASS MTUBATUBA AND TAKE OFF RAMP HLABISA AND TER CIRCLE TURN LEFT PROCEED ON R6B TO NONGOMA ENTER FT PROCEED ON R68 TO NONGOMA AND ENTER TAXI RANK
12.5	K2NPR320008820L98593 - RICHARDSBAY TO KWANGWANASE/MANGUZI FROM RICHARDS TAXI RANK ENTER KRUGER RAND ON THE ROBOT TURN LEFT JOINING BULLION BOULEVARD TURN LEFT JOINING NORTH CENTRAL ARTERIAL AND PROCEED OVER THE BRIDGE TO NSELENI, TURN RIGHT JOIN N2 PROCEED WITH N2 AND TAKE HLUHLUWE OFF RAMP TURN RIGHT JOIN R22 PROCEED TO HLUHLUWE PASS FIRST, SECOND AND THIRD AND THE FORTH CIRCLE TURN LEFT PROCEED AND TURN RIGHT CROSS RATLWAY LINE AND PROCEED WITH R22 ENTER CIRCLE BEFORE MBAZWANA AND PROCEED PASS MBAZWANA ENTER ANOTHER CIRCLE AND PROCEED PASS PHELANDABA, ENTER CIRCLE PROCEED AND ENTER THE SECOND CIRCLE AND THEN PROCEED TO MANGUZI OFFLOAD AND LOAD PASSENGERS AND RETURN BACK ON THE SAME ROUTE TO RICHARDS BAY			
12.6	FROM RICHARD CENTRAL ARTEL ENTER ERMELC JOUBERT STREL GOSFORTH PLA RAILWAY STREE	RIAL AND PROCEED OVER THE BRIDGE TURN ENTER N2 I ON VOORTREKKER STREET ON THE ROBOT TURN RIGH ET PROCEED ON N17 PROCEED PASS ERMELO PLAZA AN ZA, KEEP LEFT AND TAKE N3 GERMISTON AND PRETORI. ET TURN LEFT ENTER GERMISTON TAXI RANK PROCEED	PROCEED IT JOINING ND PROCEE A PROCEE OFFLOAD	ING BULLION BOULEVARD AND TURN LEFT JOINING NORTH PASS PONGOLA PROCEED ON N2 PASS PIET RETIEF TO ERMELO, CHURCH STREET ON THE THIRD ROBOT TURN LEFT JOIN ED ON N17 PASS LEANDRA PLAZA AND PROCEED ON N17 PASS D ON M2 GERMISTON JOIN JACK STREET AND TURN RIGHT ON AND LOAD PASSENGERS ON GERMISTON STATION 13. OUT FROM I JACK STREET THEN BACK ON THE SAME ROUTE TO RICHARDS

	De Tra	ransport partment: ansport ovince of KwaZulu-Natal		GAZETTE LGKZNG28-2021-NOV REGION: ALL
1)	Application Number	APP0114178	2)	Gazette Number: LGKZNG28-2021-NOV
3)	Applicant: SJ XABA ID NO. 620123580608 Association: RICHA	38 RDS BAY TAXI ASSOCIATION	4)	Applicant Address: P. O. BOX 1893 RICHARDS BAY 3900
5)	Existing Licence Hol ID NO. NOT APPLICA	der: NOT APPLICABLE \BLE	6)	Existing Licence Holder Address: NOT APPLICABLE
7)	Type of application:	ADD AUTHORISATIONS/ROUTES	8)	Operating Licence Number: LGKZN0703000754
9)	Vehicle Type: MINIB	SL	10)	1 X 15 (SEATED) + 0 (STANDING)
11)	Region: UTHUNGUL	U		
12.1	pass robot proceed and and pass 4 way stop pr road pass 3 way stop p	turn left on the robot and joining East central arteri oceed enter Agri-Village enter unit 1,2,3,4,5 and 6 of	al proceed pass r drop offload passe ena proceed pass	ssing Bullion Boulevard at the robot turn left joining premium Promenade obot and on the robot turn right joining Koninga road proceed pass robot ongers and load passengers then return back. Alternatively, with Koninga 3 way stop proceed pass 4 way stop proceed at the robot joining Bullion and load.

	De Tra	ransport epartment: ansport ovince of KwaZulu-Natal		GAZETTE LGKZNG28-2021-NOV REGION: ALL
1)	Application Number	: APP0115093	2)	Gazette Number: LGKZNG28-2021-NOV
3)	Applicant: AB SHEZ ID NO. 70010257150 Association: RICHA		4)	Applicant Address: P.O. BOX 8091 RICHARDS BAY
				3900
5)	Existing Licence Ho ID NO. NOT APPLIC/	Ider: NOT APPLICABLE ABLE	6)	Existing Licence Holder Address: NOT APPLICABLE
7)	Type of application:	ADD AUTHORISATIONS/ROUTES	8)	Operating Licence Number: LGKZN0703000225
9)	Vehicle Type: MINIB	US	10)	1 X 13 (SEATED) + 0 (STANDING)
11)	Region: UTHUNGUL	U		
12.1	pass robot proceed and and pass 4 way stop p road pass 3 way stop p	d turn left on the robot and joining East central arter roceed enter Agri-Village enter unit 1,2,3,4,5 and 6	ial proceed pass r drop offload passe ena proceed pass	ssing Bullion Boulevard at the robot turn left joining premium Promenade obot and on the robot turn right joining Koninga road proceed pass robot engers and load passengers then return back. Alternatively, with Koninga 3 way stop proceed pass 4 way stop proceed at the robot joining Bullion < and load.

		transport Department: Transport Province of KwaZulu-Natal		GAZETTE LGKZNG28-2021-NOV REGION: ALL
1)		nber: APP0117700	2)	Gazette Number: LGKZNG28-2021-NOV
3)	Applicant: MJ C ID NO. 53061555 Association: A F		4)	Applicant Address: PO BOX 7495 EMPANGENI RAIL 3910
5)	Existing Licence ID NO. NOT APP	a Holder: NOT APPLICABLE 'LICABLE	6)	Existing Licence Holder Address: NOT APPLICABLE
7)		ion: ADD AUTHORISATIONS/ROUTES	8)	Operating Licence Number: LGKZN0703000932
9)	Vehicle Type: M		10)	1 X 14 (SEATED) + 0 (STANDING)
11)	Region: UTHUN	GULU		
12.1	FROM APPROVE PICK UP AND DF	ROP OFF, PROCEED TO BIYELA STREET AT THE ROB	OT TURN RIGHT	BIYELA STREET, TURN RIGHT BRYNE STREET TO OK BAZAAR TO R34 MAIN ROAD PROCEED TO NKWALINI T JUNCTION. TURN RANK AND RETURN WITH THE SAME ROUTE TO A RANK WITH
12.2	290909369000HU	JM94273 - A-RANK TO KWANGWANASE		
	PICK UP AND DF ROBOT TURN LE	ROP OFF, PROCEED TO TURN RIGHT TO MAXWELL S	TREET AT THE F	BIYELA STREET, TURN RIGHT BRYNE STREET TO OK BAZAAR ROBOT TURN LEFT TO JOIN R34 PROCEED STRAIGHT AT THE 0 TURN LEFT TO P443 KWA NGWANASE TAXI RANK RETURN WITH
12.3	290909369000HL	JM94592 - A-RANK TO MTUBATUBA		
	PICK UP AND DF ROBOT TURN LE	ROP OFF, PROCEED TO TURN RIGHT TO MAXWELL S EFT TO JOIN R102 PROCEED TO JOIN N2 FROM THE 5	TREET AT THE F SOUTH AND TUF	BIYELA STREET, TURN RIGHT BRYNE STREET TO OK BAZAAR ROBOT TURN LEFT TO JOIN R34 PROCEED STRAIGHT AT THE NR RIGHT TO P237 ROAD TO MTUBATUBAT HEN TURN LEFT TO RN ALONG THE SAME ROUTES TO A RANK WITH PASSENGERS.
12.4	290909369000HL	JM94911 - A-RANK TO TONGAAT		
	PICK UP AND DF HIGHWAY), TUR	ROP OFF, PROCEED TO MAXWELL STREET AT THE R	OBOT TURN LEF	BIYELA STREET, TURN RIGHT BRYNE STREET TO OK BAZAAR FT TO JOIN R34 MAIN ROAD AT THE ROBOT (JOHN ROSS DRE TONGAAT PLAZA (TOLLGATE), TURN RIGHT TO WATSON TE TO A RANK WITH PASSENGERS

		transport Department: Transport Province of KwaZulu-Natal		GAZETTE LGKZNG28-2021-NOV REGION: ALL	
1)	Application Nun	iber: APP0117703	2)	Gazette Number: LGKZNG28-2021-NOV	
3)	Applicant: MZ M ID NO. 54111006 Association: A F		4)	Applicant Address: PO BOX 2368 EMPANGENI 3880	
5)	Existing Licence ID NO. NOT APP	• Holder: NOT APPLICABLE LICABLE	6)	Existing Licence Holder Address: NOT APPLICABLE	
7)	Type of applicat	ion: ADD AUTHORISATIONS/ROUTES	8)	Operating Licence Number: LGKZN0703001161	
9)	Vehicle Type: M	INIBUS	10)	1 X 14 (SEATED) + 0 (STANDING)	
11)	Region: UTHUN	GULU			
12.1	FROM APPROVE PICK UP AND DF	OP OFF, PROCEED TO BIYELA STREET AT THE ROB	OT TURN RIGH	BIYELA STREET, TURN RIGHT BRYNE STREET TO OK BAZAAR T TO R34 MAIN ROAD PROCEED TO NKWALINI T JUNCTION. TURN RANK AND RETURN WITH THE SAME ROUTE TO A RANK WITH	
12.2	FROM APPROVE PICK UP AND DE ROBOT TURN LE ALONG THE SAM	290909369000HUM94273 - A-RANK TO KWANGWANASE FROM APPROVED A-RANK IN EMPANGENI TURN RIGHT MAIN ROAD R34 TURN LEFT BIYELA STREET, TURN RIGHT BRYNE STREET TO OK BAZAAR PICK UP AND DROP OFF, PROCEED TO TURN RIGHT TO MAXWELL STREET AT THE ROBOT TURN LEFT TO JOIN R34 PROCEED STRAIGHT AT THE ROBOT TURN LEFT TO JOIN N2 PROCEED TURN RIGHT TO P52/1 PROCEED TO D850 TURN LEFT TO P443 KWA NGWANASE TAXI RANK RETURN WITH ALONG THE SAME ROUTE TO A RANK WITH PASSENGERS.			
12.3	290909369000HUM94592 - A-RANK TO MTUBATUBA FROM APPROVED A-RANK IN EMPANGENI TURN RIGHT MAIN ROAD R34 TURN LEFT BIYELA STREET, TURN RIGHT BRYNE STREET TO OK BAZAAR PICK UP AND DROP OFF, PROCEED TO TURN RIGHT TO MAXWELL STREET AT THE ROBOT TURN LEFT TO JOIN R34 PROCEED STRAIGHT AT THE ROBOT TURN LEFT TO JOIN R102 PROCEED TO JOIN N2 FROM THE SOUTH AND TURN RIGHT TO P237 ROAD TO MTUBATUBA THEN TURN LEFT TO RIVERVIEW ROAD TURN RIGHT TO INYATHI ROAD TO MTUBATUBA RANK AND RETURN ALONG THE SAME ROUTES TO A RANK WITH PASSENGERS.				
12.4	FROM APPROVE PICK UP AND DF HIGHWAY), TUR	OP OFF, PROCEED TO MAXWELL STREET AT THE R	OBOT TURN LE OFF RAMP BEF	T BIYELA STREET, TURN RIGHT BRYNE STREET TO OK BAZAAR FT TO JOIN R34 MAIN ROAD AT THE ROBOT (JOHN ROSS ORE TONGAAT PLAZA (TOLLGATE), TURN RIGHT TO WATSON ITE TO A RANK WITH PASSENGERS	

		transport Department: Transport Province of KwaZulu-Natal		GAZETTE LGKZNG28-2021-NOV REGION: ALL
1)	Application Nun	nber: APP0117715	2)	Gazette Number: LGKZNG28-2021-NOV
3)	Applicant: MZ M ID NO. 54111006 Association: A F		4)	Applicant Address: PO BOX 2368 EMPANGENI 3880
5)	Existing Licence ID NO. NOT APF	e Holder: NOT APPLICABLE LICABLE	6)	Existing Licence Holder Address: NOT APPLICABLE
7)	Type of applicat	ion: ADD AUTHORISATIONS/ROUTES	8)	Operating Licence Number: LGKZN0703000970
9)	Vehicle Type: M	INIBUS	10)	1 X 15 (SEATED) + 0 (STANDING)
11)	Region: UTHUN	GULU		
12.1	FROM APPROVE PICK UP AND DF	ROP OFF, PROCEED TO BIYELA STREET AT THE ROB	OT TURN RIGH	BIYELA STREET, TURN RIGHT BRYNE STREET TO OK BAZAAR I TO R34 MAIN ROAD PROCEED TO NKWALINI T JUNCTION. TURN RANK AND RETURN WITH THE SAME ROUTE TO A RANK WITH
12.2	290909369000HUM94273 - A-RANK TO KWANGWANASE FROM APPROVED A-RANK IN EMPANGENI TURN RIGHT MAIN ROAD R34 TURN LEFT BIYELA STREET, TURN RIGHT BRYNE STREET TO OK BAZAAR PICK UP AND DROP OFF, PROCEED TO TURN RIGHT TO MAXWELL STREET AT THE ROBOT TURN LEFT TO JOIN R34 PROCEED STRAIGHT AT THE ROBOT TURN LEFT TO JOIN N2 PROCEED TURN RIGHT TO PS22/1 PROCEED TO D850 TURN LEFT TO P443 KWA NGWANASE TAXI RANK RETURN WITH ALONG THE SAME ROUTE TO A RANK WITH PASSENGERS.			ROBOT TURN LEFT TO JOIN R34 PROCEED STRAIGHT AT THE
12.3	290909369000HUM94592 - A-RANK TO MTUBATUBA FROM APPROVED A-RANK IN EMPANGENI TURN RIGHT MAIN ROAD R34 TURN LEFT BIYELA STREET, TURN RIGHT BRYNE STREET TO OK BAZAAR PICK UP AND DROP OFF, PROCEED TO TURN RIGHT TO MAXWELL STREET AT THE ROBOT TURN LEFT TO JOIN R34 PROCEED STRAIGHT AT THE ROBOT TURN LEFT TO JOIN R102 PROCEED TO JOIN N2 FROM THE SOUTH AND TURN RIGHT TO P237 ROAD TO MTUBATUBA THAN TURN LEFT TO RIVERVIEW ROAD TURN RIGHT TO INYATHI ROAD TO MTUBATUBA RANK AND RETURN ALONG THE SAME ROUTES TO A RANK WITH PASSENGERS.			
12.4	FROM APPROVE PICK UP AND DE HIGHWAY), TUR	ROP OFF, PROCEED TO MAXWELL STREET AT THE R	OBOT TURN LE	BIYELA STREET, TURN RIGHT BRYNE STREET TO OK BAZAAR FT TO JOIN R34 MAIN ROAD AT THE ROBOT (JOHN ROSS ORE TONGAAT PLAZA (TOLLGATE), TURN RIGHT TO WATSON TE TO A RANK WITH PASSENGERS

		transport Department: Transport Province of KwaZulu-Natal		GAZETTE LGKZNG28-2021-NOV REGION: ALL
1)	Application Nur	nber: APP0117717	2)	Gazette Number: LGKZNG28-2021-NOV
3)	Applicant: SW M ID NO. 51012509 Association: A F		4)	Applicant Address: PO BOX 79025 EMPANGENI
				3880
5)	Existing Licence ID NO. NOT APP	e Holder: NOT APPLICABLE PLICABLE	6)	Existing Licence Holder Address: NOT APPLICABLE
7)	Type of applicat	tion: ADD AUTHORISATIONS/ROUTES	8)	Operating Licence Number: LGKZN0703000375
9)	Vehicle Type: M	IINIBUS	10)	1 X 15 (SEATED) + 0 (STANDING)
11)	Region: UTHUN	GULU		
12.1	FROM APPROVE PICK UP AND DE	ROP OFF, PROCEED TO BIYELA STREET AT THE ROB	BOT TURN RIGH	BIYELA STREET, TURN RIGHT BRYNE STREET TO OK BAZAAR T TO R34 MAIN ROAD PROCEED TO NKWALINI T JUNCTION. TURN RANK AND RETURN WITH THE SAME ROUTE TO A RANK WITH
12.2	290909369000HU	JM94273 - A-RANK TO KWANGWANASE		
	PICK UP AND DE ROBOT TURN LE	ROP OFF, PROCEED TO TURN RIGHT TO MAXWELL S	STREET AT THE	BIYELA STREET, TURN RIGHT BRYNE STREET TO OK BAZAAR ROBOT TURN LEFT TO JOIN R34 PROCEED STRAIGHT AT THE 50 TURN LEFT TO P443 KWA NGWANASE TAXI RANK RETURN WITH
12.3	290909369000HU	JM94592 - A-RANK TO MTUBATUBA		
	PICK UP AND DE ROBOT TURN LE	ROP OFF, PROCEED TO TURN RIGHT TO MAXWELL S EFT TO JOIN R102 PROCEED TO JOIN N2 FROM THE	STREET AT THE SOUTH AND TU	BIYELA STREET, TURN RIGHT BRYNE STREET TO OK BAZAAR ROBOT TURN LEFT TO JOIN R34 PROCEED STRAIGHT AT THE RN RIGHT TO P237 ROAD TO MTUBATUBA THEN TURN LEFT TO RN ALONG THE SAME ROUTES TO A RANK WITH PASSENGERS.
12.4	290909369000HU	JM94911 - A-RANK TO TONGAAT		
	PICK UP AND DE HIGHWAY), TUR	ROP OFF, PROCEED TO MAXWELL STREET AT THE R	OBOT TURN LE	I BIYELA STREET, TURN RIGHT BRYNE STREET TO OK BAZAAR FT TO JOIN R34 MAIN ROAD AT THE ROBOT (JOHN ROSS ORE TONGAAT PLAZA (TOLLGATE), TURN RIGHT TO WATSON ITE TO A RANK WITH PASSENGERS

		transport Department: Transport Province of KwaZulu-Natal		GAZETTE LGKZNG28-2021-NOV REGION: ALL
1)	Application Nun	nber: APP0117722	2)	Gazette Number: LGKZNG28-2021-NOV
3)	Applicant: M MV ID NO. 55022354 Association: A F		4)	Applicant Address: P O BOX 847 EMPANGENI 3880
5)	Existing Licence ID NO. NOT APF	e Holder: NOT APPLICABLE PLICABLE	6)	Existing Licence Holder Address: NOT APPLICABLE
7)	Type of applicat	tion: ADD AUTHORISATIONS/ROUTES	8)	Operating Licence Number: LGKZN0703000773
9)	Vehicle Type: M	INIBUS	10)	1 X 15 (SEATED) + 0 (STANDING)
11)	Region: UTHUN	GULU		
12.1	FROM APPROVE PICK UP AND DF	ROP OFF, PROCEED TO BIYELA STREET AT THE ROB	BOT TURN RIGH	BIYELA STREET, TURN RIGHT BRYNE STREET TO OK BAZAAR TO R34 MAIN ROAD PROCEED TO NKWALINI T JUNCTION. TURN RANK AND RETURN WITH THE SAME ROUTE TO A RANK WITH
12.2	290909369000HUM94273 - A-RANK TO KWANGWANASE FROM APPROVED A-RANK IN EMPANGENI TURN RIGHT MAIN ROAD R34 TURN LEFT BIYELA STREET, TURN RIGHT BRYNE STREET TO OK BAZAAR PICK UP AND DROP OFF, PROCEED TO TURN RIGHT TO MAXWELL STREET AT THE ROBOT TURN LEFT TO JOIN R34 PROCEED STRAIGHT AT THE ROBOT TURN LEFT TO JOIN N2 PROCEED TURN RIGHT TO P52/1 PROCEED TO D850 TURN LEFT TO P443 KWA NGWANASE TAXI RANK RETURN WITH ALONG THE SAME ROUTE TO A RANK WITH PASSENGERS.			
12.3	290909369000HUM94592 - A-RANK TO MTUBATUBA FROM APPROVED A-RANK IN EMPANGENI TURN RIGHT MAIN ROAD R34 TURN LEFT BIYELA STREET, TURN RIGHT BRYNE STREET TO OK BAZAAR PICK UP AND DROP OFF, PROCEED TO TURN RIGHT TO MAXWELL STREET AT THE ROBOT TURN LEFT TO JOIN R34 PROCEED STRAIGHT AT THE ROBOT TURN LEFT TO JOIN R102 PROCEED TO JOIN N2 FROM THE SOUTH AND TURN RIGHT TO P237 ROAD TO MTUBATUBA THEN TURN LEFT TO RIVERVIEW ROAD TURN RIGHT TO INYATHI ROAD TO MTUBATUBA RANK AND RETURN ALONG THE SAME ROUTES TO A RANK WITH PASSENGERS.			
12.4	FROM APPROVE PICK UP AND DF HIGHWAY), TUR	ROP OFF, PROCEED TO MAXWELL STREET AT THE R	OBOT TURN LE	BIYELA STREET, TURN RIGHT BRYNE STREET TO OK BAZAAR FT TO JOIN R34 MAIN ROAD AT THE ROBOT (JOHN ROSS ORE TONGAAT PLAZA (TOLLGATE), TURN RIGHT TO WATSON TE TO A RANK WITH PASSENGERS

		transport Department: Transport Province of KwaZulu-Natal		GAZETTE LGKZNG28-2021-NOV REGION: ALL
1)	Application Nun	iber: APP0117725	2)	Gazette Number: LGKZNG28-2021-NOV
3)	Applicant: VA M ID NO. 49033055 Association: A F		4)	Applicant Address: P O BOX 797 ESIKHAWINI 3887
5)	Existing Licence ID NO. NOT APP	• Holder: NOT APPLICABLE LICABLE	6)	Existing Licence Holder Address: NOT APPLICABLE
7)	Type of applicat	ion: ADD AUTHORISATIONS/ROUTES	8)	Operating Licence Number: LGKZN0703000956
9)	Vehicle Type: M	INIBUS	10)	1 X 13 (SEATED) + 0 (STANDING)
11)	Region: UTHUN	GULU		
12.1	FROM APPROVE PICK UP AND DF	OP OFF, PROCEED TO BIYELA STREET AT THE ROL	BOT TURN RIGH	BIYELA STREET, TURN RIGHT BRYNE STREET TO OK BAZAAR T TO R34 MAIN ROAD PROCEED TO NKWALINI T JUNCTION. TURN RANK AND RETURN WITH THE SAME ROUTE TO A RANK WITH
12.2	290909369000HUM94273 - A-RANK TO KWANGWANASE FROM APPROVED A-RANK IN EMPANGENI TURN RIGHT MAIN ROAD R34 TURN LEFT BIYELA STREET, TURN RIGHT BRYNE STREET TO OK BAZAAR PICK UP AND DROP OFF, PROCEED TO TURN RIGHT TO MAXWELL STREET AT THE ROBOT TURN LEFT TO JOIN R34 PROCEED STRAIGHT AT THE ROBOT TURN LEFT TO JOIN N2 PROCEED TURN RIGHT TO PS22/1 PROCEED TO D850 TURN LEFT TO P443 KWA NGWANASE TAXI RANK RETURN WITH ALONG THE SAME ROUTE TO A RANK WITH PASSENGERS.			ROBOT TURN LEFT TO JOIN R34 PROCEED STRAIGHT AT THE
12.3	290909369000HUM94592 - A-RANK TO MTUBATUBA FROM APPROVED A-RANK IN EMPANGENI TURN RIGHT MAIN ROAD R34 TURN LEFT BIYELA STREET, TURN RIGHT BRYNE STREET TO OK BAZAAR PICK UP AND DROP OFF, PROCEED TO TURN RIGHT TO MAXWELL STREET AT THE ROBOT TURN LEFT TO JOIN R34 PROCEED STRAIGHT AT THE ROBOT TURN LEFT TO JOIN R102 PROCEED TO JOIN N2 FROM THE SOUTH AND TURN RIGHT TO P237 ROAD TO MTUBATUBA THEN TURN LEFT TO RIVERVIEW ROAD TURN RIGHT TO INYATHI ROAD TO MTUBATUBA RANK AND RETURN ALONG THE SAME ROUTES TO A RANK WITH PASSENGERS.			
12.4	FROM APPROVE PICK UP AND DF HIGHWAY), TUR	OP OFF, PROCEED TO MAXWELL STREET AT THE F	ROBOT TURN LE	T BIYELA STREET, TURN RIGHT BRYNE STREET TO OK BAZAAR FT TO JOIN R34 MAIN ROAD AT THE ROBOT (JOHN ROSS ORE TONGAAT PLAZA (TOLLGATE), TURN RIGHT TO WATSON ITE TO A RANK WITH PASSENGERS

	transport Department: Transport Province of KwaZulu-Natal		GAZETTE LGKZNG28-2021-NOV REGION: ALL
1)	Application Number: APP0117726	2)	Gazette Number: LGKZNG28-2021-NOV
3)	Applicant: VA MAJOLA ID NO. 4903305592082 Association: A RANK TAXI ASSOCIATION	4)	Applicant Address: P O BOX 797 ESIKHAWINI 3880
5)	Existing Licence Holder: NOT APPLICABLE ID NO. NOT APPLICABLE	6)	Existing Licence Holder Address: NOT APPLICABLE
7)	Type of application: ADD AUTHORISATIONS/ROUTES	8)	Operating Licence Number: LGKZN0703000502
9)	Vehicle Type: MINIBUS	10)	1 X 15 (SEATED) + 0 (STANDING)
11)	Region: UTHUNGULU		
12.1	290909369000HUM93954 - A-RANK TO ULUNDI FROM APPROVED A-RANK IN EMPANGENI TURN RIGHT MAIN ROAD R34 PICK UP AND DROP OFF, PROCEED TO BIYELA STREET AT THE ROBOT T RIGHT TO R66 PROCEED WITH R66, TURN RIGHT TO P/. PROCEED TO UL PASSENGERS.	FURN RIGH	T TO R34 MAIN ROAD PROCEED TO NKWALINI T JUNCTION. TURN
12.2	290909369000HUM94273 - A-RANK TO KWANGWANASE FROM APPROVED A-RANK IN EMPANGENI TURN RIGHT MAIN ROAD R34 PICK UP AND DROP OFF, PROCEED TO TURN RIGHT TO MAXWELL STRE ROBOT TURN LEFT TO JOIN N2 PROCEED TURN RIGHT TO P522/1 PROCI ALONG THE SAME ROUTE TO A RANK WITH PASSENGERS.	ET AT THE	ROBOT TURN LEFT TO JOIN R34 PROCEED STRAIGHT AT THE
12.3	290909369000HUM94592 - A-RANK TO MTUBATUBA FROM APPROVED A-RANK IN EMPANGENI TURN RIGHT MAIN ROAD R34 PICK UP AND DROP OFF, PROCEED TO TURN RIGHT TO MAXWELL STRE ROBOT TURN LEFT TO JOIN R102 PROCEED TO JOIN N2 FROM THE SOU RIVERVIEW ROAD TURN RIGHT TO INYATHI ROAD TO MTUBATUBA RANK	ET AT THE	ROBOT TURN LEFT TO JOIN R34 PROCEED STRAIGHT AT THE RN RIGHT TO P237 ROAD TO MTUBATUBA THEN TURN LEFT TO
12.4	290909369000HUM94911 - A-RANK TO TONGAAT FROM APPROVED A-RANK IN EMPANGENI TURN RIGHT MAIN ROAD R34, PICK UP AND DROP OFF, PROCEED TO MAXWELL STREET AT THE ROBC HIGHWAY), TURN RIGHT TO JOIN N2 PROCEED WITH N2 TURN LEFT OFF HIGHWAY PROCEED TO TONGAAT TAXI RANK AND RETURN ALONG THE	T TURN LE	FT TO JOIN R34 MAIN ROAD AT THE ROBOT (JOHN ROSS ORE TONGAAT PLAZA (TOLLGATE), TURN RIGHT TO WATSON

		transport Department: Transport Province of KwaZulu-Natal		GAZETTE LGKZNG28-2021-NOV REGION: ALL
1)	Application Nun	nber: APP0117729	2)	Gazette Number: LGKZNG28-2021-NOV
3)	Applicant: BZ Q ID NO. 71062954 Association: A F		4)	Applicant Address: P O BOX 2368 EMPANGENI 3880
5)	Existing Licence ID NO. NOT APP	e Holder: NOT APPLICABLE °LICABLE	6)	Existing Licence Holder Address: NOT APPLICABLE
7)	Type of applicat	ion: ADD AUTHORISATIONS/ROUTES	8)	Operating Licence Number: LGKZN0703000528
9)	Vehicle Type: M	INIBUS	10)	1 X 14 (SEATED) + 0 (STANDING)
11)	Region: UTHUN	GULU		
12.1	FROM APPROVE PICK UP AND DF	ROP OFF, PROCEED TO BIYELA STREET AT THE ROBO	OT TURN RIGH	BIYELA STREET, TURN RIGHT BRYNE STREET TO OK BAZAAR T TO R34 MAIN ROAD PROCEED TO NKWALINI T JUNCTION. TURN RANK AND RETURN WITH THE SAME ROUTE TO A RANK WITH
12.2	FROM APPROVE PICK UP AND DF ROBOT TURN LE ALONG THE SAM	299909369000HUM94273 - A-RANK TO KWANGWANASE FROM APPROVED A-RANK IN EMPANGENI TURN RIGHT MAIN ROAD R34 TURN LEFT BIYELA STREET, TURN RIGHT BRYNE STREET TO OK BAZAAR PICK UP AND DROP OFF, PROCEED TO TURN RIGHT TO MAXWELL STREET AT THE ROBOT TURN LEFT TO JOIN R34 PROCEED STRAIGHT AT THE ROBOT TURN LEFT TO JOIN N2 PROCEED TURN RIGHT TO PS22/1 PROCEED TO D850 TURN LEFT TO P443 KWA NGWANASE TAXI RANK RETURN WITH ALONG THE SAME ROUTE TO A RANK WITH PASSENGERS.		
12.3	290909369000HUM94592 - A-RANK TO MTUBATUBA FROM APPROVED A-RANK IN EMPANGENI TURN RIGHT MAIN ROAD R34 TURN LEFT BIYELA STREET, TURN RIGHT BRYNE STREET TO OK BAZAAR PICK UP AND DROP OFF, PROCEED TO TURN RIGHT TO MAXWELL STREET AT THE ROBOT TURN LEFT TO JOIN R34 PROCEED STRAIGHT AT THE ROBOT TURN LEFT TO JOIN R102 PROCEED TO JOIN N2 FROM THE SOUTH AND TURN RIGHT TO P237 ROAD TO MTUBATUBA THEN TURN LEFT TO RIVERVIEW ROAD TURN RIGHT TO INYATHI ROAD TO MTUBATUBA RANK AND RETURN ALONG THE SAME ROUTES TO A RANK WITH PASSENGERS.			
12.4	FROM APPROVE PICK UP AND DF HIGHWAY), TUR	ROP OFF, PROCEED TO MAXWELL STREET AT THE RO	DBOT TURN LE	T BIYELA STREET, TURN RIGHT BRYNE STREET TO OK BAZAAR FT TO JOIN R34 MAIN ROAD AT THE ROBOT (JOHN ROSS ORE TONGAAT PLAZA (TOLLGATE), TURN RIGHT TO WATSON JTE TO A RANK WITH PASSENGERS

	transport Department: Transport Province of KwaZulu-Natal		GAZETTE LGKZNG28-2021-NOV REGION: ALL
1)	Application Number: APP0117737	2)	Gazette Number: LGKZNG28-2021-NOV
3)	Applicant: MS SIBIYA ID NO. 6010105965084 Association: A RANK TAXI ASSOCIATION	4)	Applicant Address: P O BOX 8686 EMPANGENI 3880
5)	Existing Licence Holder: NOT APPLICABLE ID NO. NOT APPLICABLE	6)	Existing Licence Holder Address: NOT APPLICABLE
7)	Type of application: ADD AUTHORISATIONS/ROUTES	8)	Operating Licence Number: LGKZN0703000209
9)	Vehicle Type: MINIBUS	10)	1 X 15 (SEATED) + 0 (STANDING)
11)	Region: UTHUNGULU		
12.1	290909369000HUM93954 - A-RANK TO ULUNDI FROM APPROVED A-RANK IN EMPANGENI TURN RIGHT MAIN ROAD R34 TL PICK UP AND DROP OFF, PROCEED TO BIYELA STREET AT THE ROBOT TU RIGHT TO R66 PROCEED WITH R66, TURN RIGHT TO P/. PROCEED TO ULUI PASSENGERS.	RN RIGH	T TO R34 MAIN ROAD PROCEED TO NKWALINI T JUNCTION. TURN
12.2	290909369000HUM94273 - A-RANK TO KWANGWANASE FROM APPROVED A-RANK IN EMPANGENI TURN RIGHT MAIN ROAD R34 TU PICK UP AND DROP OFF, PROCEED TO TURN RIGHT TO MAXWELL STREET ROBOT TURN LEFT TO JOIN N2 PROCEED TURN RIGHT TO P522/1 PROCEE ALONG THE SAME ROUTE TO A RANK WITH PASSENGERS.	F AT THE	ROBOT TURN LEFT TO JOIN R34 PROCEED STRAIGHT AT THE
12.3	290909369000HUM94592 - A-RANK TO MTUBATUBA FROM APPROVED A-RANK IN EMPANGENI TURN RIGHT MAIN ROAD R34 TL PICK UP AND DROP OFF, PROCEED TO TURN RIGHT TO MAXWELL STREET ROBOT TURN LEFT TO JOIN R102 PROCEED TO JOIN N2 FROM THE SOUTH RIVERVIEW ROAD TURN RIGHT TO INYATHI ROAD TO MTUBATIDBA RANK A	F AT THE I AND TUI	ROBOT TURN LEFT TO JOIN R34 PROCEED STRAIGHT AT THE RN RIGHT TO P237 ROAD TO MTUBATUBA THEN TURN LEFT TO
12.4	290909369000HUM94911 - A-RANK TO TONGAAT FROM APPROVED A-RANK IN EMPANGENI TURN RIGHT MAIN ROAD R34, TI PICK UP AND DROP OFF, PROCEED TO MAXWELL STREET AT THE ROBOT HIGHWAY), TURN RIGHT TO JOIN N2 PROCEED WITH N2 TURN LEFT OFF R HIGHWAY PROCEED TO TONGAAT TAXI RANK AND RETURN ALONG THE S	TURN LE	FT TO JOIN R34 MAIN ROAD AT THE ROBOT (JOHN ROSS ORE TONGAAT PLAZA (TOLLGATE), TURN RIGHT TO WATSON

		transport Department: Transport Province of KwaZulu-Natal		GAZETTE LGKZNG28-2021-NOV REGION: ALL
1)	Application Nun	nber: APP0117738	2)	Gazette Number: LGKZNG28-2021-NOV
3)	Applicant: MS S ID NO. 60101059 Association: A F		4)	Applicant Address: P O BOX 8686 EMPANGENI 3880
5)	Existing Licence ID NO. NOT APP	∋ Holder: NOT APPLICABLE ′LICABLE	6)	Existing Licence Holder Address: NOT APPLICABLE
7)	Type of applicat	ion: ADD AUTHORISATIONS/ROUTES	8)	Operating Licence Number: LGKZN0703000199
9)	Vehicle Type: M	INIBUS	10)	1 X 15 (SEATED) + 0 (STANDING)
11)	Region: UTHUN	GULU		
12.1	FROM APPROVE PICK UP AND DF	ROP OFF, PROCEED TO BIYELA STREET AT THE ROB	OT TURN RIGH	BIYELA STREET, TURN RIGHT BRYNE STREET TO OK BAZAAR T TO R34 MAIN ROAD PROCEED TO NKWALINI T JUNCTION. TURN RANK AND RETURN WITH THE SAME ROUTE TO A RANK WITH
12.2	FROM APPROVE PICK UP AND DE ROBOT TURN LE ALONG THE SAM	299909369000HUM94273 - A-RANK TO KWANGWANASE FROM APPROVED A-RANK IN EMPANGENI TURN RIGHT MAIN ROAD R34 TURN LEFT BIYELA STREET, TURN RIGHT BRYNE STREET TO OK BAZAAR PICK UP AND DROP OFF, PROCEED TO TURN RIGHT TO MAXWELL STREET AT THE ROBOT TURN LEFT TO JOIN R34 PROCEED STRAIGHT AT THE ROBOT TURN LEFT TO JOIN N2 PROCEED TURN RIGHT TO P522/1 PROCEED TO D850 TURN LEFT TO P443 KWA NGWANASE TAXI RANK RETURN WITH ALONG THE SAME ROUTE TO A RANK WITH PASSENGERS.		
12.3	290909369000HUM94592 - A-RANK TO MTUBATUBA FROM APPROVED A-RANK IN EMPANGENI TURN RIGHT MAIN ROAD R34 TURN LEFT BIYELA STREET, TURN RIGHT BRYNE STREET TO OK BAZAAR PICK UP AND DROP OFF, PROCEED TO TURN RIGHT TO MAXWELL STREET AT THE ROBOT TURN LEFT TO JOIN R34 PROCEED STRAIGHT AT THE ROBOT TURN LEFT TO JOIN R102 PROCEED TO JOIN N2 FROM THE SOUTH AND TURN RIGHT TO P237 ROAD TO MTUBATUBA THEN TURN LEFT TO RIVERVIEW ROAD TURN RIGHT TO INYATHI ROAD TO MTUBATUBA RANK AND RETURN ALONG THE SAME ROUTES TO A RANK WITH PASSENGERS.			
12.4	FROM APPROVE PICK UP AND DF HIGHWAY), TUR	ROP OFF, PROCEED TO MAXWELL STREET AT THE R	OBOT TURN LE OFF RAMP BEF	T BIYELA STREET, TURN RIGHT BRYNE STREET TO OK BAZAAR FT TO JOIN R34 MAIN ROAD AT THE ROBOT (JOHN ROSS ORE TONGAAT PLAZA (TOLLGATE), TURN RIGHT TO WATSON ITE TO A RANK WITH PASSENGERS

		transport Department: Transport Province of KwaZulu-Natal		GAZETTE LGKZNG28-2021-NOV REGION: ALL
1)	Application Nun	nber: APP0117740	2)	Gazette Number: LGKZNG28-2021-NOV
3)	Applicant: DH M ID NO. 68071306 Association: A F		4)	Applicant Address: PO BOX 2375 EMPANGENI 3880
5)	Existing Licence ID NO. NOT APF	a Holder: NOT APPLICABLE LICABLE	6)	Existing Licence Holder Address: NOT APPLICABLE
7)	Type of applicat	ion: ADD AUTHORISATIONS/ROUTES	8)	Operating Licence Number: LGKZN0703000166
9)	Vehicle Type: M	INIBUS	10)	1 X 15 (SEATED) + 0 (STANDING)
11)	Region: UTHUN	GULU		
12.1	FROM APPROVE PICK UP AND DF	ROP OFF, PROCEED TO BIYELA STREET AT THE ROI	BOT TURN RIGH	BIYELA STREET, TURN RIGHT BRYNE STREET TO OK BAZAAR T TO R34 MAIN ROAD PROCEED TO NKWALINI T JUNCTION. TURN RANK AND RETURN WITH THE SAME ROUTE TO A RANK WITH
12.2	290909369000HUM94273 - A-RANK TO KWANGWANASE FROM APPROVED A-RANK IN EMPANGENI TURN RIGHT MAIN ROAD R34 TURN LEFT BIYELA STREET, TURN RIGHT BRYNE STREET TO OK BAZAAR PICK UP AND DROP OFF, PROCEED TO TURN RIGHT TO MAXWELL STREET AT THE ROBOT TURN LEFT TO JOIN R34 PROCEED STRAIGHT AT THE ROBOT TURN LEFT TO JOIN N2 PROCEED TURN RIGHT TO PS2/1 PROCEED TO D850 TURN LEFT TO P443 KWA NGWANASE TAXI RANK RETURN WITH ALONG THE SAME ROUTE TO A RANK WITH PASSENGERS.			
12.3	290909369000HUM94592 - A-RANK TO MTUBATUBA FROM APPROVED A-RANK IN EMPANGENI TURN RIGHT MAIN ROAD R34 TURN LEFT BIYELA STREET, TURN RIGHT BRYNE STREET TO OK BAZAAR PICK UP AND DROP OFF, PROCEED TO TURN RIGHT TO MAXWELL STREET AT THE ROBOT TURN LEFT TO JOIN R34 PROCEED STRAIGHT AT THE ROBOT TURN LEFT TO JOIN R102 PROCEED TO JOIN N2 FROM THE SOUTH AND TURN RIGHT TO P237 ROAD TO MTUBATUBA THEN TURN LEFT TO RIVERVIEW ROAD TURN RIGHT TO INYATHI ROAD TO MTUBATUBA RANK AND RETURN ALONG THE SAME ROUTES TO A RANK WITH PASSENGERS.			
12.4	FROM APPROVE PICK UP AND DE HIGHWAY), TUR	ROP OFF, PROCEED TO MAXWELL STREET AT THE F	ROBOT TURN LE	T BIYELA STREET, TURN RIGHT BRYNE STREET TO OK BAZAAR FT TO JOIN R34 MAIN ROAD AT THE ROBOT (JOHN ROSS ORE TONGAAT PLAZA (TOLLGATE), TURN RIGHT TO WATSON ITE TO A RANK WITH PASSENGERS

		transport Department: Transport Province of KwaZulu-Natal		GAZETTE LGKZNG28-2021-NOV REGION: ALL
1)	Application Nun	nber: APP0117741	2)	Gazette Number: LGKZNG28-2021-NOV
3)	Applicant: BZ Q ID NO. 71062954 Association: A F		4)	Applicant Address: P O BOX 2368 EMPANGENI 3880
5)	Existing Licence ID NO. NOT APP	e Holder: NOT APPLICABLE °LICABLE	6)	Existing Licence Holder Address: NOT APPLICABLE
7)	Type of applicat	ion: ADD AUTHORISATIONS/ROUTES	8)	Operating Licence Number: LGKZN0703000529
9)	Vehicle Type: M	INIBUS	10)	1 X 15 (SEATED) + 0 (STANDING)
11)	Region: UTHUN	GULU		
12.1	FROM APPROVE PICK UP AND DF	ROP OFF, PROCEED TO BIYELA STREET AT THE ROBO	OT TURN RIGH	BIYELA STREET, TURN RIGHT BRYNE STREET TO OK BAZAAR T TO R34 MAIN ROAD PROCEED TO NKWALINI T JUNCTION. TURN RANK AND RETURN WITH THE SAME ROUTE TO A RANK WITH
12.2	FROM APPROVE PICK UP AND DF ROBOT TURN LE ALONG THE SAM	290909369000HUM94273 - A-RANK TO KWANGWANASE FROM APPROVED A-RANK IN EMPANGENI TURN RIGHT MAIN ROAD R34 TURN LEFT BIYELA STREET, TURN RIGHT BRYNE STREET TO OK BAZAAR PICK UP AND DROP OFF, PROCEED TO TURN RIGHT TO MAXWELL STREET AT THE ROBOT TURN LEFT TO JOIN R34 PROCEED STRAIGHT AT THE ROBOT TURN LEFT TO JOIN N2 PROCEED TURN RIGHT TO PS22/1 PROCEED TO D850 TURN LEFT TO P443 KWA NGWANASE TAXI RANK RETURN WITH ALONG THE SAME ROUTE TO A RANK WITH PASSENGERS.		
12.3	290909369000HUM94592 - A-RANK TO MTUBATUBA FROM APPROVED A-RANK IN EMPANGENI TURN RIGHT MAIN ROAD R34 TURN LEFT BIYELA STREET, TURN RIGHT BRYNE STREET TO OK BAZAAR PICK UP AND DROP OFF, PROCEED TO TURN RIGHT TO MAXWELL STREET AT THE ROBOT TURN LEFT TO JOIN R34 PROCEED STRAIGHT AT THE ROBOT TURN LEFT TO JOIN R102 PROCEED TO JOIN N2 FROM THE SOUTH AND TURN RIGHT TO P237 ROAD TO MTUBATUBA THEN TURN LEFT TO RIVERVIEW ROAD TURN RIGHT TO INYATHI ROAD TO MTUBATUBA RANK AND RETURN ALONG THE SAME ROUTES TO A RANK WITH PASSENGERS.			
12.4	FROM APPROVE PICK UP AND DF HIGHWAY), TUR	ROP OFF, PROCEED TO MAXWELL STREET AT THE RO	DBOT TURN LE	T BIYELA STREET, TURN RIGHT BRYNE STREET TO OK BAZAAR FT TO JOIN R34 MAIN ROAD AT THE ROBOT (JOHN ROSS ORE TONGAAT PLAZA (TOLLGATE), TURN RIGHT TO WATSON ITE TO A RANK WITH PASSENGERS

		transport Department: Transport Province of KwaZulu-Natal		GAZETTE LGKZNG28-2021-NOV REGION: ALL
1)	Application Nun	nber: APP0117745	2)	Gazette Number: LGKZNG28-2021-NOV
3)	Applicant: DH M ID NO. 68071306 Association: A F		4)	Applicant Address: PO BOX 2375 EMPANGENI 3880
5)	Existing Licence ID NO. NOT APF	a Holder: NOT APPLICABLE LICABLE	6)	Existing Licence Holder Address: NOT APPLICABLE
7)	Type of applicat	ion: ADD AUTHORISATIONS/ROUTES	8)	Operating Licence Number: LGKZN0703001129
9)	Vehicle Type: M	INIBUS	10)	1 X 15 (SEATED) + 0 (STANDING)
11)	Region: UTHUN	GULU		
12.1	FROM APPROVE PICK UP AND DF	ROP OFF, PROCEED TO BIYELA STREET AT THE ROI	BOT TURN RIGH	BIYELA STREET, TURN RIGHT BRYNE STREET TO OK BAZAAR I TO R34 MAIN ROAD PROCEED TO NKWALINI T JUNCTION. TURN RANK AND RETURN WITH THE SAME ROUTE TO A RANK WITH
12.2	290909369000HUM94273 - A-RANK TO KWANGWANASE FROM APPROVED A-RANK IN EMPANGENI TURN RIGHT MAIN ROAD R34 TURN LEFT BIYELA STREET, TURN RIGHT BRYNE STREET TO OK BAZAAR PICK UP AND DROP OFF, PROCEED TO TURN RIGHT TO MAXWELL STREET AT THE ROBOT TURN LEFT TO JOIN R34 PROCEED STRAIGHT AT THE ROBOT TURN LEFT TO JOIN N2 PROCEED TURN RIGHT TO PS2/1 PROCEED TO D850 TURN LEFT TO P443 KWA NGWANASE TAXI RANK RETURN WITH ALONG THE SAME ROUTE TO A RANK WITH PASSENGERS.			
12.3	290909369000HUM94592 - A-RANK TO MTUBATUBA FROM APPROVED A-RANK IN EMPANGENI TURN RIGHT MAIN ROAD R34 TURN LEFT BIYELA STREET, TURN RIGHT BRYNE STREET TO OK BAZAAR PICK UP AND DROP OFF, PROCEED TO TURN RIGHT TO MAXWELL STREET AT THE ROBOT TURN LEFT TO JOIN R34 PROCEED STRAIGHT AT THE ROBOT TURN LEFT TO JOIN R102 PROCEED TO JOIN N2 FROM THE SOUTH AND TURN RIGHT TO P237 ROAD TO MTUBATUBA THEN TURN LEFT TO RIVERVIEW ROAD TURN RIGHT TO INYATHI ROAD TO MTUBATUBA RANK AND RETURN ALONG THE SAME ROUTES TO A RANK WITH PASSENGERS.			
12.4	FROM APPROVE PICK UP AND DE HIGHWAY), TUR	ROP OFF, PROCEED TO MAXWELL STREET AT THE F	ROBOT TURN LE	BIYELA STREET, TURN RIGHT BRYNE STREET TO OK BAZAAR FT TO JOIN R34 MAIN ROAD AT THE ROBOT (JOHN ROSS ORE TONGAAT PLAZA (TOLLGATE), TURN RIGHT TO WATSON TE TO A RANK WITH PASSENGERS

	transport Department: Transport Province of KwaZulu-Natal		GAZETTE LGKZNG28-2021-NOV REGION: ALL
1)	Application Number: APP0117750	2)	Gazette Number: LGKZNG28-2021-NOV
3)	Applicant: D MKHIZE ID NO. 6410245490086 Association: A RANK TAXI ASSOCIATION	4)	Applicant Address: PO BOX 20080 EMPANGENI
			3880
5)	Existing Licence Holder: NOT APPLICABLE ID NO. NOT APPLICABLE	6)	Existing Licence Holder Address: NOT APPLICABLE
7)	Type of application: ADD AUTHORISATIONS/ROUTES	8)	Operating Licence Number: LGKZN0703000237
9)	Vehicle Type: MINIBUS	10)	1 X 15 (SEATED) + 0 (STANDING)
11)	Region: UTHUNGULU		
12.1	PICK UP AND DROP OFF, PROCEED TO BIYELA STREET AT TH	E ROBOT TURN RIGH	T BIYELA STREET, TURN RIGHT BRYNE STREET TO OK BAZAAR IT TO R34 MAIN ROAD PROCEED TO NKWALINI T JUNCTION. TURN RANK AND RETURN WITH THE SAME ROUTE TO A RANK WITH
12.2	290909369000HUM94273 - A-RANK TO KWANGWANASE		
	PICK UP AND DROP OFF, PROCEED TO TURN RIGHT TO MAXW	ELL STREET AT THE	T BIYELA STREET, TURN RIGHT BRYNE STREET TO OK BAZAAR ROBOT TURN LEFT TO JOIN R34 PROCEED STRAIGHT AT THE 50 TURN LEFT TO P443 KWA NGWANASE TAXI RANK RETURN WITH
12.3	290909369000HUM94592 - A-RANK TO MTUBATUBA		
	PICK UP AND DROP OFF, PROCEED TO TURN RIGHT TO MAXW ROBOT TURN LEFT TO JOIN R102 PROCEED TO JOIN N2 FROM	/ELL STREET AT THE I THE SOUTH AND TU	T BIYELA STREET, TURN RIGHT BRYNE STREET TO OK BAZAAR ROBOT TURN LEFT TO JOIN R34 PROCEED STRAIGHT AT THE INN RIGHT TO P237 ROAD TO MTUBATUBA THEN TURN LEFT TO JRN ALONG THE SAME ROUTES TO A RANK WITH PASSENGERS.
12.4	290909369000HUM94911 - A-RANK TO TONGAAT		
	PICK UP AND DROP OFF, PROCEED TO MAXWELL STREET AT	THE ROBOT TURN LE	FORE TONGAAT PLAZA (TOLLGATE), TURN RIGHT TO WATSON

	transport Department: Transport Province of KwaZulu	u-Natal		GAZETTE LGKZNG28-2021-NOV REGION: ALL
1)	Application Number: APP0119799		2)	Gazette Number: LGKZNG28-2021-NOV
3)	Applicant: MJ CEBEKHULU ID NO. 5306155591080 Association: A RANK TAXI ASSOCIATION		4)	Applicant Address: PO BOX 7495 EMPANGENI RAIL 3910
5)	Existing Licence Holder: NOT APPLICABLI ID NO. NOT APPLICABLE	E	6)	Existing Licence Holder Address: NOT APPLICABLE
7)	Type of application: ADD AUTHORISATION	NS/ROUTES	8)	Operating Licence Number: LGKZN0703000262
9)	Vehicle Type: MINIBUS		10)	1 X 15 (SEATED) + 0 (STANDING)
11)	Region: UTHUNGULU			
12.1	PICK UP AND DROP OFF, PROCEED TO BIYEL	IRN RIGHT MAIN ROAD R34 TUF A STREET AT THE ROBOT TUR	N RIGH	BIYELA STREET, TURN RIGHT BRYNE STREET TO OK BAZAAR T TO R34 MAIN ROAD PROCEED TO NKWALINI T JUNCTION. TURN RANK AND RETURN WITH THE SAME ROUTE TO A RANK WITH
12.2	290909369000HUM94273 - A-RANK TO KWANGWANASE FROM APPROVED A-RANK IN EMPANGENI TURN RIGHT MAIN ROAD R34 TURN LEFT BIYELA STREET, TURN RIGHT BRYNE STREET TO OK BAZAAR PICK UP AND DROP OFF, PROCEED TO TURN RIGHT TO MAXWELL STREET AT THE ROBOT TURN LEFT TO JOIN R34 PROCEED STRAIGHT AT THE ROBOT TURN LEFT TO JOIN N2 PROCEED TURN RIGHT TO P522/1 PROCEED TO D850 TURN LEFT TO P443 KWA NGWANASE TAXI RANK RETURN WITH ALONG THE SAME ROUTE TO A RANK WITH PASSENGERS.			
12.3	290909369000HUM94592 - A-RANK TO MTUBATUBA FROM APPROVED A-RANK IN EMPANGENI TURN RIGHT MAIN ROAD R34 TURN LEFT BIYELA STREET, TURN RIGHT BRYNE STREET TO OK BAZAAR PICK UP AND DROP OFF, PROCEED TO TURN RIGHT TO MAXWELL STREET AT THE ROBOT TURN LEFT TO JOIN R34 PROCEED STRAIGHT AT THE ROBOT TURN LEFT TO JOIN R102 PROCEED TO JOIN N2 FROM THE SOUTH AND TURN RIGHT TO P237 ROAD TO MTUBATUBA THEN TURN LEFT TO RIVERVIEW ROAD TURN RIGHT TO INVATHI ROAD TO MTUBATUBA RANK AND RETURN ALONG THE SAME ROUTES TO A RANK WITH PASSENGERS.			
12.4	PICK UP AND DROP OFF, PROCEED TO MAXV	IRN RIGHT MAIN ROAD R34, TUI VELL STREET AT THE ROBOT T ED WITH N2 TURN LEFT OFF RA	URN LE MP BEF	T BIYELA STREET, TURN RIGHT BRYNE STREET TO OK BAZAAR FT TO JOIN R34 MAIN ROAD AT THE ROBOT (JOHN ROSS ORE TONGAAT PLAZA (TOLLGATE), TURN RIGHT TO WATSON JTE TO A RANK WITH PASSENGERS

		transport Department: Transport Province of KwaZulu-Natal		GAZETTE LGKZNG28-2021-NOV REGION: ALL
1)	Application Num	iber: APP0119967	2)	Gazette Number: LGKZNG28-2021-NOV
3)	Applicant: SN N ID NO. 75032155 Association: A F		4)	Applicant Address: P O BOX 2153 EMPANGENI 3880
5)	Existing Licence ID NO. NOT APP	Holder: NOT APPLICABLE LICABLE	6)	Existing Licence Holder Address: NOT APPLICABLE
7)	Type of applicat	ion: ADD AUTHORISATIONS/ROUTES	8)	Operating Licence Number: LGKZN0703000904
9)	Vehicle Type: M	INIBUS	10)	1 X 15 (SEATED) + 0 (STANDING)
11)	Region: UTHUN	GULU		
12.1	FROM APPROVE PICK UP AND DF	ROP OFF, PROCEED TO BIYELA STREET AT THE RO	OBOT TURN RIGH	BIYELA STREET, TURN RIGHT BRYNE STREET TO OK BAZAAR T TO R34 MAIN ROAD PROCEED TO NKWALINI T JUNCTION. TURN RANK AND RETURN WITH THE SAME ROUTE TO A RANK WITH
12.2	FROM APPROVE PICK UP AND DR ROBOT TURN LE ALONG THE SAM	299909369000HUM94273 - A-RANK TO KWANGWANASE FROM APPROVED A-RANK IN EMPANGENI TURN RIGHT MAIN ROAD R34 TURN LEFT BIYELA STREET, TURN RIGHT BRYNE STREET TO OK BAZAAR PICK UP AND DROP OFF, PROCEED TO TURN RIGHT TO MAXWELL STREET AT THE ROBOT TURN LEFT TO JOIN R34 PROCEED STRAIGHT AT THE ROBOT TURN LEFT TO JOIN N2 PROCEED TO TURN RIGHT TO P522/1 PROCEED TO D850 TURN LEFT TO P443 KWA NGWANASE TAXI RANK RETURN WITH ALONG THE SAME ROUTE TO A RANK WITH PASSENGERS.		
12.3	290909369000HUM94592 - A-RANK TO MTUBATUBA FROM APPROVED A-RANK IN EMPANGENI TURN RIGHT MAIN ROAD R34 TURN LEFT BIYELA STREET, TURN RIGHT BRYNE STREET TO OK BAZAAR PICK UP AND DROP OFF, PROCEED TO TURN RIGHT TO MAXWELL STREET AT THE ROBOT TURN LEFT TO JOIN R34 PROCEED STRAIGHT AT THE ROBOT TURN LEFT TO JOIN R102 PROCEED TO JOIN N2 FROM THE SOUTH AND TURN RIGHT TO P237 ROAD TO MTUBATUBA THEN TURN LEFT TO RIVERVIEW ROAD TURN RIGHT TO INYATHI ROAD TO MTUBATUBA RANK AND RETURN ALONG THE SAME ROUTES TO A RANK WITH PASSENGERS.			
12.4	FROM APPROVE PICK UP AND DF HIGHWAY), TURI	ROP OFF, PROCEED TO MAXWELL STREET AT THE	ROBOT TURN LE	T BIYELA STREET, TURN RIGHT BRYNE STREET TO OK BAZAAR FT TO JOIN R34 MAIN ROAD AT THE ROBOT (JOHN ROSS ORE TONGAAT PLAZA (TOLLGATE), TURN RIGHT TO WATSON JTE TO A RANK WITH PASSENGERS

	transport Department: Transport Province of KwaZulu-Natal		GAZETTE LGKZNG28-2021-NOV REGION: ALL
1)	Application Number: APP0119969	2)	Gazette Number: LGKZNG28-2021-NOV
3)	Applicant: D MKHIZE ID NO. 6410245490086 Association: A RANK TAXI ASSOCIATION	4)	Applicant Address: PO BOX 20080 EMPANGENI
5)	Existing Licence Holder: NOT APPLICABLE ID NO. NOT APPLICABLE	6)	3880 Existing Licence Holder Address: NOT APPLICABLE
7)	Type of application: ADD AUTHORISATIONS/ROUTES	8)	Operating Licence Number: LGKZN0703000238
9)	Vehicle Type: MINIBUS	10)	1 X 15 (SEATED) + 0 (STANDING)
11)	Region: UTHUNGULU		
12.1	290909369000HUM93954 - A-RANK TO ULUNDI FROM APPROVED A-RANK IN EMPANGENI TURN RIGHT MAIN ROAD I PICK UP AND DROP OFF, PROCEED TO BIYELA STREET AT THE ROB RIGHT TO R66 PROCEED WITH R66, TURN RIGHT TO P/. PROCEED TO PASSENGERS.	OT TURN RIGH	T TO R34 MAIN ROAD PROCEED TO NKWALINI T JUNCTION. TURN
12.2	290909369000HUM94273 - A-RANK TO KWANGWANASE		
	FROM APPROVED A-RANK IN EMPANGENI TURN RIGHT MAIN ROAD I PICK UP AND DROP OFF, PROCEED TO TURN RIGHT TO MAXWELL S ROBOT TURN LEFT TO JOIN N2 PROCEED TURN RIGHT TO P522/1 PF ALONG THE SAME ROUTE TO A RANK WITH PASSENGERS.	TREET AT THE	ROBOT TURN LEFT TO JOIN R34 PROCEED STRAIGHT AT THE
12.3	290909369000HUM94592 - A-RANK TO MTUBATUBA FROM APPROVED A-RANK IN EMPANGENI TURN RIGHT MAIN ROAD I PICK UP AND DROP OFF, PROCEED TO TURN RIGHT TO MAXWELL S ROBOT TURN LEFT TO JOIN R102 PROCEED TO JOIN N2 FROM THE 3 RIVERVIEW ROAD TURN RIGHT TO INYATHI ROAD TO MTUBATUBA R	TREET AT THE	ROBOT TURN LEFT TO JOIN R34 PROCEED STRAIGHT AT THE RN RIGHT TO P237 ROAD TO MTUBATUBA THEN TURN LEFT TO
12.4	290909369000HUM94911 - A-RANK TO TONGAAT FROM APPROVED A-RANK IN EMPANGENI TURN RIGHT MAIN ROAD I PICK UP AND DROP OFF, PROCEED TO MAXWELL STREET AT THE R HIGHWAY), TURN RIGHT TO JOIN N2 PROCEED WITH N2 TURN LEFT HIGHWAY PROCEED TO TONGAAT TAXI RANK AND RETURN ALONG	R34, TURN LEFT OBOT TURN LE OFF RAMP BEF	BIYELA STREET, TURN RIGHT BRYNE STREET TO OK BAZAAR FT TO JOIN R34 MAIN ROAD AT THE ROBOT (JOHN ROSS ORE TONGAAT PLAZA (TOLLGATE), TURN RIGHT TO WATSON

		transport Department: Transport Province of KwaZulu-Natal		GAZETTE LGKZNG28-2021-NOV REGION: ALL
1)	Application Nun	nber: APP0121138	2)	Gazette Number: LGKZNG28-2021-NOV
3)	Applicant: SD M ID NO. 74031154 Association: RIG		4)	Applicant Address: P.O. BOX 321 ST LUCIA 3936
5)	Existing Licence ID NO. NOT APP	e Holder: NOT APPLICABLE ² LICABLE	6)	Existing Licence Holder Address: NOT APPLICABLE
7)	Type of applicat	ion: ADD AUTHORISATIONS/ROUTES	8)	Operating Licence Number: LGKZN0703000201
9)	Vehicle Type: M	INIBUS	10)	1 X 15 (SEATED) + 0 (STANDING)
11)	Region: UTHUN	GULU		
12.1	I K2NPR320008820L98609 - RICHARDSBAY TO ALTON FROM RICHARDS BAY TAXI ASSOCIATION JOIN KRUGER RAND TURN LEFT JOINING BULLION BOULEVARD ON THE ROBOT TURN RIGHT JOINING GULDENGRACHT AND PROCEED TO ALTON TURN RIGHT JOINING CHALK LINE AND TURN RIGHT JOINING GELEIRGANG OFFLOAD AND LOAD PASSENGERS AND RETURN BACK ON THE SAME ROUTE TO RICHARDSBAY TAXI RANK.			
12.2	FROM RICHARD RIGHT TO JOIN		OT TURN RIG	HT JOINING BULLION BOULEVARD PROCEED TO R34 THEN TURN TERCHANGE BUSINESS PARK OFFLOAD AND LOAD PASSENGERS
12.3	FROM RICHARD CENTRAL ARTER NONGOMA AND CIRCLE BEFORE	RI AL AND PROCEED OVER THE BRIDGE TURN RIGHT EN TURN LEFT JOINING R6B PROCEED AND PASS GAME RI	Í TURN LEF1 NTER N2 PR ESERVE EN LE TURN LE	JOINING BULLION BOULEVARD TURN LEFT JOINING NORTH DCEED PASS MTUBATUBA AND TAKE OFF RAMP HLABISA AND TER CIRCLE TURN LEFT PROCEED ON R6B TO NONGOMA ENTER FT PROCEED ON R68 TO NONGOMA AND ENTER TAXI RANK
12.4				
12.5	FROM RICHARD ARTERIAL AND F JOIN R22 PROCE RATLWAY LINE PROCEED PASS	PROCEED OVER THE BRIDGE TO NSELENI, TURN RIGHT EED TO HLUHLUWE PASS FIRST, SECOND AND THIRD AI AND PROCEED WITH R22 ENTER CIRCLE BEFORE MBAZ	RN LEFT JOI JOIN N2 PR ND THE FOR WANA AND HE SECOND	NING BULLION BOULEVARD TURN LEFT JOINING NORTH CENTRAL DOCEED WITH N2 AND TAKE HLUHLUWE OFF RAMP TURN RIGHT TH CIRCLE TURN LEFT PROCEED AND TURN RIGHT CROSS PROCEED PASS MBAZWANA ENTER ANOTHER CIRCLE AND CIRCLE AND THEN PROCEED TO MANGUZI OFFLOAD AND LOAD
12.6	pass robot procee and pass 4 way s road pass 3 way s	ed and turn left on the robot and joining East central arterial pro top proceed enter Agri-Village enter unit 1,2,3,4,5 and 6 drop	oceed pass ro offload passe proceed pass	ssing Bullion Boulevard at the robot turn left joining premium Promenade bot and on the robot turn right joining Koninga road proceed pass robot ngers and load passengers then return back. Alternatively, with Koninga 3 way stop proceed pass 4 way stop proceed at the robot joining Bullion and load.

	transport Department: Transport Province of KwaZulu-Natal		GAZETTE LGKZNG28-2021-NOV REGION: ALL
1)	Application Number: APP0121318	2)	Gazette Number: LGKZNG28-2021-NOV
3)	Applicant: NL SITHOLE ID NO. 6206160689086 Association: RICHARDS BAY TAXI ASSOCIATION	4)	Applicant Address: P.O. BOX 1893 RICHARDS BAY
5)	Existing Licence Holder: NOT APPLICABLE ID NO. NOT APPLICABLE	6)	3900 Existing Licence Holder Address: NOT APPLICABLE
7)	Type of application: ADD AUTHORISATIONS/ROUTES	8)	Operating Licence Number: LGKZN0703000739
9)	Vehicle Type: MINIBUS	10)	1 X 15 (SEATED) + 0 (STANDING)
11)	Region: UTHUNGULU		
12.1	2207W32207W200051541 - RICHARDS BAY TO MEERENSEE FROM RICHARDSBAY RANK, ENTER WEST CENTRAL ARTERIAL, TU THE JOHN ROSS PARKWAY, PROCEED WITH THE SAME ROAD, PAS MEERENSEE SUBURB, PASS ROAD LIKE PIENKIE POOL, CRAYFISH MEERENSEE STOP & RETURN	SS SMALLROADS	, E.G. BAYVIEW, BOULEVARD ENTERING THE BEACH, THEN ENTER
12.2	2207W32207W000051543 - RICHARDS BAY TO BRACKENHAM FROM RICHARDSBAY TAXI RANK, JOIN WEST CENTRAL ARTERIAL, OFFLOAD PASSENGERS, PASSING WILDENWEIDE, USING ANTELOR AND LOAD PASSENGERS THEN BACK TO THE RICHARDSBAY TAXI	PE ALLEY, OFFLO	IE LEFT, JOINING R34, ENTERING VELDENVLEI, PASS VERBAN, DAD PASSENGERS, ENTER BRACKENHAM, VIA FIBROS, OFFLOAD
12.3	K2NPR320008820L98609 - RICHARDSBAY TO ALTON FROM RICHARDS BAY TAXI ASSOCIATION JOIN KRUGER RAND TUF GULDENGRACHT AND PROCEED TO ALTON TURN RIGHT JOINING (PASSENGERS AND RETURN BACK ON THE SAME ROUTE TO RICHA	CHALK LINE AND	TURN RIGHT JOINING GELEIRGANG OFFLOAD AND LOAD
12.4	K2NPR320008820L98617 - RICHARDSBAY TO JUNCTION BUSINESS FROM RICHARDSBAY TAXI RANK JOINING KRUGER RAND ON THE F RIGHT TO JOIN JOHN ROSS HIGHWAY (R34), TURN RIGHT ENTER T AND RETURN BACK ON THE SAME ROUTE TO RICHARDSBAY	ROBOT TURN RIG	
12.5	2207W32206YH10051538 - RICHARDSBAY TO NONGOMA VIA ULUND FROM RICHARDSBAY RANK JOINING WEST CENTRAL ARTERIAL, C/ JOINING WITH R34, JOIN R66 AT NDUNDULU MOUNTAIN, TURN RIGI UNTIL REACHING MASHONA TURN-OFF, ARRIVING AT NONGOMA T RANK.	ARRY ON WITH T HT AT R66, PROC	CEED STRAIGHT UNTIL REACHING ULUNDI TURN OFF, STRAIGHT
12.6	K2NPR320008820L98577 - RICHARDS BAY TO NONGOMA (ALTERNA FROM RICHARDSBAY TAXI RANK ENTER KRUGER RAND ON THE R CENTRAL ARTERI AL AND PROCEED OVER THE BRIDGE TURN RIG NONGOMA AND TURN LEFT JOINING R6B PROCEED AND PASS GAM CIRCLE BEFORE HLABISA THEN PASS HLABISA, ENTER ANOTHER (OFFLOAD AND LOAD PASSENGERS AND THEN RETURN BACK TO R	OBOŤ TURN LEF HT ENTER N2 PR ME RESERVE EN CIRCLE TURN LE	OCEED PASS MTUBATUBA AND TAKE OFF RAMP HLABISA AND TER CIRCLE TURN LEFT PROCEED ON R6B TO NONGOMA ENTER
12.7	K2NPR320008820L98593 - RICHARDSBAY TO KWANGWANASE/MAN FROM RICHARDS TAXI RANK ENTER KRUGER RAND ON THE ROBO ARTERIAL AND PROCEED OVER THE BRIDGE TO NSELENI, TURN R JOIN R22 PROCEED TO HLUHLUWE PASS FIRST, SECOND AND THI RATLWAY LINE AND PROCEED WITH R22 ENTER CIRCLE BEFORE M PROCEED PASS PHELANDABA, ENTER CIRCLE PROCEED AND ENT PASSENGERS AND RETURN BACK ON THE SAME ROUTE TO RICHA	OT TURN LEFT JO LIGHT JOIN N2 PF RD AND THE FOF MBAZWANA AND TER THE SECONI	RTH CIRCLE TURN LEFT PROCEED AND TURN RIGHT CROSS PROCEED PASS MBAZWANA ENTER ANOTHER CIRCLE AND

		transport Department: Transport Province of KwaZulu-Natal		GAZETTE LGKZNG28-2021-NOV REGION: ALL
1)	Application Nun	nber: APP0122746	2)	Gazette Number: LGKZNG28-2021-NOV
3)	Applicant: VM M ID NO. 56062853 Association: RIG		4)	Applicant Address: P O BOX 999 RICHARDS BAY 3900
5)	Existing Licence ID NO. NOT APP	9 Holder: NOT APPLICABLE LICABLE	6)	Existing Licence Holder Address: NOT APPLICABLE
7)	Type of applicat	ion: ADD AUTHORISATIONS/ROUTES	8)	Operating Licence Number: LGKZN0703000707
9)	Vehicle Type: M	INIBUS	10)	1 X 14 (SEATED) + 0 (STANDING)
11)	Region: UTHUN	GULU		
12.1	1 KZNNRCBC601NS121601 - From Richards bay Taxi rank join In Kruger rand pass robot crossing Bullion Boulevard at the robot turn left joining premium Promenade pass robot proceed and turn left on the robot and joining East central arterial proceed pass robot and on the robot turn right joining Koninga road proceed pass robot and pass 4 way stop proceed enter Agri-Village enter unit 1,2,3,4,5 and 6 drop offload passengers and load passengers then return back. Alternatively, with Koninga road pass 3 way stop proceed on the 3 way stop true right joining Kruger Rand and turn left enter the taxi rank and load.			
12.2	FROM RICHARD GULDENGRACH		LINE AND	BULLION BOULEVARD ON THE ROBOT TURN RIGHT JOINING TURN RIGHT JOINING GELEIRGANG OFFLOAD AND LOAD NK.
12.3	FROM RICHARD RIGHT TO JOIN			GHT JOINING BULLION BOULEVARD PROCEED TO R34 THEN TURN TERCHANGE BUSINESS PARK OFFLOAD AND LOAD PASSENGERS
12.4	FROM RICHARD CENTRAL ARTEI NONGOMA AND CIRCLE BEFORE	RI AL AND PROCEED OVER THE BRIDGE TURN RIGHT ENT TURN LEFT JOINING R6B PROCEED AND PASS GAME RES	TER N2 PR SERVE EN E TURN LE	T JOINING BULLION BOULEVARD TURN LEFT JOINING NORTH OCEED PASS MTUBATUBA AND TAKE OFF RAMP HLABISA AND TER CIRCLE TURN LEFT PROCEED ON R6B TO NONGOMA ENTER FT PROCEED ON R68 TO NONGOMA AND ENTER TAXI RANK
12.5	K2NPR320008820L98593 - RICHARDSBAY TO KWANGWANASE/MANGUZI FROM RICHARDS TAXI RANK ENTER KRUGER RAND ON THE ROBOT TURN LEFT JOINING BULLION BOULEVARD TURN LEFT JOINING NORTH CENTRAL ARTERIAL AND PROCEED OVER THE BRIDGE TO NSELENI, TURN RIGHT JOIN N2 PROCEED WITH N2 AND TAKE HLUHLUWE OFF RAMP TURN RIGHT JOIN R22 PROCEED TO HLUHLUWE PASS FIRST, SECOND AND THIRD AND THE FORTH CIRCLE TURN LEFT PROCEED AND TURN RIGHT CROSS RATLWAY LINE AND PROCEED WITH R22 ENTER CIRCLE BEFORE MBAZWANA AND PROCEED PASS MBAZWANA ENTER ANOTHER CIRCLE AND PROCEED PASS PHELANDABA, ENTER CIRCLE PROCEED AND ENTER THE SECOND CIRCLE AND THEN PROCEED TO MANGUZI OFFLOAD AND LOAD PASSENGERS AND RETURN BACK ON THE SAME ROUTE TO RICHARDS BAY			
12.6	FROM RICHARD CENTRAL ARTEL ENTER ERMELC JOUBERT STREL GOSFORTH PLA RAILWAY STREE	RIAL AND PROCEED OVER THE BRIDGE TURN ENTER N2 F ON VOORTREKKER STREET ON THE ROBOT TURN RIGH ET PROCEED ON N17 PROCEED PASS ERMELO PLAZA AN ZA, KEEP LEFT AND TAKE N3 GERMISTON AND PRETORIA ET TURN LEFT ENTER GERMISTON TAXI RANK PROCEED (PROCEED T JOINING D PROCEE A PROCEE OFFLOAD	ING BULLION BOULEVARD AND TURN LEFT JOINING NORTH PASS PONGOLA PROCEED ON N2 PASS PIET RETIEF TO ERMELO, CHURCH STREET ON THE THIRD ROBOT TURN LEFT JOIN ED ON N17 PASS LEANDRA PLAZA AND PROCEED ON N17 PASS D ON M2 GERMISTON JOIN JACK STREET AND TURN RIGHT ON AND LOAD PASSENGERS ON GERMISTON STATION 13. OUT FROM I JACK STREET THEN BACK ON THE SAME ROUTE TO RICHARDS

2		transport Department: Transport Province of KwaZulu-Natal		GAZETTE LGKZNG28-2021-NOV REGION: ALL
1)	Application Nun	nber: APP0122747	2)	Gazette Number: LGKZNG28-2021-NOV
3)	Applicant: VM M ID NO. 56062853 Association: RIG		4)	Applicant Address: P O BOX 999 RICHARDS BAY 3900
5)	Existing Licence ID NO. NOT APF	e Holder: NOT APPLICABLE PLICABLE	6)	Existing Licence Holder Address: NOT APPLICABLE
7)	Type of applicat	ion: ADD AUTHORISATIONS/ROUTES	8)	Operating Licence Number: LGKZN0703000681
9)	Vehicle Type: M	INIBUS	-, 10)	1 X 13 (SEATED) + 0 (STANDING)
11)	Region: UTHUN	GULU		
12.1	1.1 KZNNRCBC601NS121601 - From Richards bay Taxi rank join In Kruger rand pass robot crossing Bullion Boulevard at the robot turn left joining premium Promenade pass robot proceed and turn left on the robot and joining East central arterial proceed pass robot and on the robot turn right joining Koninga road proceed pass robot and pass 4 way stop proceed enter Agri-Village enter unit 1,2,3,4,5 and 6 drop offload passengers and load passengers then return back. Alternatively, with Koninga road proceed pass 3 way stop proceed on the 3 way stop turn right joining Via Verbena proceed pass 3 way stop proceed pass 4 way stop proceed at the robot turn right joining Kruer Rand and turn left enter the taxi rank and load.			
12.2	FROM RICHARD GULDENGRACH	OL98609 - RICHARDSBAY TO ALTON S BAY TAXI ASSOCIATION JOIN KRUGER RAND TURN LI T AND PROCEED TO ALTON TURN RIGHT JOINING CHAI ND RETURN BACK ON THE SAME ROUTE TO RICHARDS	LK LINE AND	BULLION BOULEVARD ON THE ROBOT TURN RIGHT JOINING TURN RIGHT JOINING GELEIRGANG OFFLOAD AND LOAD NK.
12.3	FROM RICHARD RIGHT TO JOIN		OT TURN RIG	CHT JOINING BULLION BOULEVARD PROCEED TO R34 THEN TURN TERCHANGE BUSINESS PARK OFFLOAD AND LOAD PASSENGERS
12.4	FROM RICHARD CENTRAL ARTEI NONGOMA AND CIRCLE BEFORE	RI AL AND PROCEED OVER THE BRIDGE TURN RIGHT E TURN LEFT JOINING R6B PROCEED AND PASS GAME R	Ť TURN LEFT NTER N2 PRO RESERVE EN CLE TURN LE	JOINING BULLION BOULEVARD TURN LEFT JOINING NORTH DCEED PASS MTUBATUBA AND TAKE OFF RAMP HLABISA AND TER CIRCLE TURN LEFT PROCEED ON R6B TO NONGOMA ENTER FT PROCEED ON R68 TO NONGOMA AND ENTER TAXI RANK
12.5	K2NPR320008820L98593 - RICHARDSBAY TO KWANGWANASE/MANGUZI FROM RICHARDS TAXI RANK ENTER KRUGER RAND ON THE ROBOT TURN LEFT JOINING BULLION BOULEVARD TURN LEFT JOINING NORTH CENTRAL ARTERIAL AND PROCEED OVER THE BRIDGE TO NSELENI, TURN RIGHT JOIN N2 PROCEED WITH N2 AND TAKE HLUHLUWE OFF RAMP TURN RIGHT JOIN R22 PROCEED TO HLUHLUWE PASS FIRST, SECOND AND THIRD AND THE FORTH CIRCLE TURN LEFT PROCEED AND TURN RIGHT CROSS RATUWAY LINE AND PROCEED WITH R22 ENTER CIRCLE BEFORE MBAZWANA AND PROCEED PASS MBAZWANA ENTER ANOTHER CIRCLE AND PROCEED PASS PHELANDABA, ENTER CIRCLE PROCEED AND THIRT THE SECOND CIRCLE AND THEN PROCEED TO MANGUZI OFFLOAD AND LOAD PASSENGERS AND RETURN BACK ON THE SAME ROUTE TO RICHARDS BAY			
12.6	FROM RICHARD CENTRAL ARTEL ENTER ERMELC JOUBERT STREL GOSFORTH PLA RAILWAY STREE	RIAL AND PROCEED OVER THE BRIDGE TURN ENTER N I ON VOORTREKKER STREET ON THE ROBOT TURN RIG ET PROCEED ON N17 PROCEED PASS ERMELO PLAZA A ZA, KEEP LEFT AND TAKE N3 GERMISTON AND PRETOF ET TURN LEFT ENTER GERMISTON TAXI RANK PROCEE	2 PROCEED GHT JOINING AND PROCEE RIA PROCEEI D OFFLOAD	ING BULLION BOULEVARD AND TURN LEFT JOINING NORTH PASS PONGOLA PROCEED ON N2 PASS PIET RETIEF TO ERMELO, CHURCH STREET ON THE THIRD ROBOT TURN LEFT JOIN ED ON N17 PASS LEANDRA PLAZA AND PROCEED ON N17 PASS O ON M2 GERMISTON JOIN JACK STREET AND TURN RIGHT ON AND LOAD PASSENGERS ON GERMISTON STATION 13. OUT FROM I JACK STREET THEN BACK ON THE SAME ROUTE TO RICHARDS

		transport Department: Transport Province of KwaZulu-Natal		GAZETTE LGKZNG28-2021-NOV REGION: ALL
1)	Application Num	nber: APP0123024	2)	Gazette Number: LGKZNG28-2021-NOV
3)	Applicant: JH KH ID NO. 75100505 Association: RIC		4)	Applicant Address: P O BOX 2330 EMPANGENI 3880
5)	Existing Licence ID NO. NOT APP	Bit Holder: NOT APPLICABLE LICABLE	6)	Existing Licence Holder Address: NOT APPLICABLE
7)	Type of applicat	ion: ADD AUTHORISATIONS/ROUTES	8)	Operating Licence Number: LGKZN0703000295
9)	Vehicle Type: M	INIBUS	10)	1 X 15 (SEATED) + 0 (STANDING)
11)	Region: UTHUN	GULU		
12.1	pass robot procee and pass 4 way st road pass 3 way s	d and turn left on the robot and joining East central arteri top proceed enter Agri-Village enter unit 1,2,3,4,5 and 6 c	al proceed pass r Irop offload passe ena proceed pass	ssing Bullion Boulevard at the robot turn left joining premium Promenade obot and on the robot turn right joining Koninga road proceed pass robot engers and load passengers then return back. Alternatively, with Koninga 3 way stop proceed pass 4 way stop proceed at the robot joining Bullion and load.

		transport Department: Transport Province of KwaZulu-Natal		GAZETTE LGKZNG28-2021-NOV REGION: ALL
1)	Application Nun	nber: APP0123025	2)	Gazette Number: LGKZNG28-2021-NOV
3)	Applicant: JH KI ID NO. 75100505 Association: RIC		4)	Applicant Address: P O BOX 2330 EMPANGENI
5)	Existing Licence ID NO. NOT APP	e Holder: NOT APPLICABLE PLICABLE	6)	3880 Existing Licence Holder Address: NOT APPLICABLE
7)	Type of applicat	ion: ADD AUTHORISATIONS/ROUTES	8)	Operating Licence Number: LGKZN0703000360
9)	Vehicle Type: M	INIBUS	, 10)	1 X 15 (SEATED) + 0 (STANDING)
11)	Region: UTHUN	GULU	-	
12.1	2.1 KZNNRCBC601NS121601 - From Richards bay Taxi rank join In Kruger rand pass robot crossing Bullion Boulevard at the robot turn left joining premium Promenade pass robot proceed and turn left on the robot and joining East central arterial proceed pass robot and on the robot turn right joining Koninga road proceed pass robot and pass 4 way stop proceed enter Agri-Village enter unit 1,2,3,4,5 and 6 drop offload passengers and load passengers then return back. Alternatively, with Koninga road pass 3 way stop proceed on the 3 way stop to turn right joining Kruger Rand and turn left enter the taxi rank and load.			
12.2	FROM RICHARD GULDENGRACH	OL98609 - RICHARDSBAY TO ALTON S BAY TAXI ASSOCIATION JOIN KRUGER RAND TURN LEF T AND PROCEED TO ALTON TURN RIGHT JOINING CHALK ND RETURN BACK ON THE SAME ROUTE TO RICHARDSB/	LINE AND	
12.3	FROM RICHARD RIGHT TO JOIN			GHT JOINING BULLION BOULEVARD PROCEED TO R34 THEN TURN TERCHANGE BUSINESS PARK OFFLOAD AND LOAD PASSENGERS
12.4				
12.5	K2NPR320008820L98593 - RICHARDSBAY TO KWANGWANASE/MANGUZI FROM RICHARDS TAXI RANK ENTER KRUGER RAND ON THE ROBOT TURN LEFT JOINING BULLION BOULEVARD TURN LEFT JOINING NORTH CENTRAL ARTERIAL AND PROCEED OVER THE BRIDGE TO NSELENI, TURN RIGHT JOIN N2 PROCEED WITH N2 AND TAKE HLUHLUWE OFF RAMP TURN RIGHT JOIN R22 PROCEED TO HLUHLUWE PASS FIRST, SECOND AND THIRD AND THE FORTH CIRCLE TURN LEFT PROCEED AND TURN RIGHT CROSS RATLWAY LINE AND PROCEED WITH R22 ENTER CIRCLE BEFORE MBAZWANA AND PROCEED PASS MBAZWANA ENTER ANOTHER CIRCLE AND PROCEED PASS PHELANDABA, ENTER CIRCLE PROCEED AND ENTER THE SECOND CIRCLE AND THEN PROCEED TO MANGUZI OFFLOAD AND LOAD PASSENGERS AND RETURN BACK ON THE SAME ROUTE TO RICHARDS BAY			
12.6	FROM RICHARD CENTRAL ARTEI ENTER ERMELO JOUBERT STREI GOSFORTH PLA RAILWAY STREI	RIAL AND PROCEED OVER THE BRIDGE TURN ENTER N2 F I ON VOORTREKKER STREET ON THE ROBOT TURN RIGH ET PROCEED ON N17 PROCEED PASS ERMELO PLAZA AN ZA, KEEP LEFT AND TAKE N3 GERMISTON AND PRETORIA ET TURN LEFT ENTER GERMISTON TAXI RANK PROCEED (PROCEED T JOINING D PROCEE A PROCEEI OFFLOAD	ING BULLION BOULEVARD AND TURN LEFT JOINING NORTH PASS PONGOLA PROCEED ON N2 PASS PIET RETIEF TO ERMELO, CHURCH STREET ON THE THIRD ROBOT TURN LEFT JOIN ED ON N17 PASS LEANDRA PLAZA AND PROCEED ON N17 PASS D ON M2 GERMISTON JOIN JACK STREET AND TURN RIGHT ON AND LOAD PASSENGERS ON GERMISTON STATION 13. OUT FROM I JACK STREET THEN BACK ON THE SAME ROUTE TO RICHARDS

~		transport		GAZETTE
2		Department:		
4		Transport Province of KwaZulu-Natal		REGION: ALL
4)	Application Num	nber: APP0046538	2)	Gazette Number: LGKZNG28-2021-NOV
1) 3)	Applicant: VP D		2) 4)	Applicant Address:
3)	ID NO. 64062955		4)	P O BOX 7394 ULUNDI
5)	Existing Licence ID NO. NOT APF	9 Holder: NOT APPLICABLE PLICABLE	6)	3838 Existing Licence Holder Address: NOT APPLICABLE
7)	Type of applicat	ion: ADD AUTHORISATIONS/ROUTES	8)	Operating Licence Number: LGKZN0803000566
ý 9)	Vehicle Type: M	INIBUS	10)	1 X 15 (SEATED) + 0 (STANDING)
11)	Region: ZULULA	ND		
12.1	FROM ULUNDI P GUMEDE STREE LOADING AND C	30 - ULUNDI TO MABEDLANA (LOCAL) LAZA TAXI RANK TURN RIGHT TO JOIN PRINCESS MAGC IT WHICH BECOMES UMKHULUTSHANE STREET AND TUI IFFLOADING ALONG THE ROAD, TURN RIGHT ON THE RE ONG THE ROAD AND TURN BACK TO ULUNDI PLAZA TA)	RN TO JOIN SERVOIR T	
12.2	FROM ULUNDI P	G THE ROAD STRAIGHT AND PASS MAQHINGA HIGH SCH	IOOL TURN	S KING DINIZULU STRAIGHT TO MKHAZANE LOADING AND OFF- RIGHT TOWARDS GODLUMKHONTO PRIMARY SCHOOL AND TURN TURN BACK TO ULUNDI PLAZA TAXI RANK USING THE SAME
12.3	FROM ULUNDI P	28 - ULUNDI TO UNIT A (LOCAL) LAZA TAXI RANK TURN RIGHT TO JOIN PRINCESS MAGC AD TURN LEFT TO JOIN MFOLOZI STREET AND TURN BA(OGO AND TU CK TO ULUI	JRN LEFT TO JOIN KING DINIZULU STREET, TURN LEFT TO JOIN NDI PLAZA TAXI RANK USING THE SAME ROUTE.
12.4	FROM ULUNDI P PASS UNIT C LC SECTION D AND	ADING AND OFF LOADING ALONG THE ROAD PASS, PRI TURN LEFT TO JOIN DR. DENNIS MADIDE STREET PROC NRIGHT TO JON F.T MDLALOSE STREET LOADING AND C	NCE DABUL	ET AND TURN LEFT JOIN KING ZWELITHINI STREET PROCEED AND AMANZI SCHOOL TURN RIGHT TO JOIN KING SHAKA STREET TO D ENTHONJANENI STREET LOADING AND OFF LOADING ALONG IG ALONG THE ROAD. TURN BACK TO ULUNDI PLAZA TAXI RANK
12.5	FROM ULUNDI P	26 - ULUNDI TO MASHONA (LOCAL) LAZA TAXI RANK TURN RIGHT TO JOIN PRINCESS MAGC 3 THE ROAD, PASS MAHLABATHINI PRIMARY SCHOOL TU F. FRANCIS HOSPITAL AND TURN BACK TO ULUNDI PLAZ	JRN RIGHT	JRN RIGHT TO JOIN KING DINIZULU ROAD LOADING AND OFF TO JOIN P702 LOADING AND OFF LOADING ALONG THE ROAD K USING THE SAME ROUTE.
12.6	FROM ULUNDI P JOIN P244\MAYI PROCEED TO K	WANE-MASHONA JUNCTION TURN RIGHT WITH D1721 TC WAPHINDANGENE RESERVE LOADING AND OFF LOADIN G THE ROAD, PROCEED WITH D1717 TO VEZUNYAWO AN	O NKONJEN G ALONG T	ET AND TURN RIGHT TO JOIN KING DINIZULU AND TURN LEFT TO I HOSPITAL LOADING AND OFF LOADING ALONG THE ROAD HE ROAD, PROCEED TO KWANGILAZI STORE LOADING AND OFF 7A AND TURN RIGHT WITH P244 BACK TO ULUNDI PLAZA TAXI
12.7	FROM ULUNDI P LEFT WITH P244	PROCEED TO MHLAHLANE RESERVE LOADING AND OF	F LOADING	T AND TURN RIGHT TO JOIN KING DINIZULU STREET AND TURN ALONG THE ROAD, PASS THWASANE HIGH SCHOOL PROCEED TO BACK TO ULUNDI PLAZA TAXI RANK USING THE SAME ROUTES.
12.8	FROM ULUNDI P RIGHT TO JOIN ROAD AND PRO ALONG THE RO/ LOMO RESERVE PROCEED WITH	2702 PROCEED AND PASS MASHONA, PASS ST FRANSIS CEED TO XOLO LOADING AND OFF LOADING ALONG TH AD AND TURN LEFT TO XASANA RESERVE LOADING AND LOADING AND OFF LOADING ALONG THE ROAD ,PROCE	6, Pass KW/ E Road Pf O OFF Load EED TO ISIF ING Along	ET AND TURN RIGHT TO JOIN KING DINIZULU HIGHWAY AND TURN AVUTHELA RESERVE, LOADING AND OFF LOADING ALONG THE ROCEED TO ISPHIVA RESERVELOMO LOADING AND OFF LOADING ING ALONG THE ROAD.AND TURN BACK TO P702 PROCEED TO HIVA RESERVE LOADING AND OFF LOADING ALONG THE ROAD THE ROAD AND PASS MTHUNZIWOXOLO SCHOOL PROCEED UNDI PLAZA TAXI RANK USING THE SAME ROUTE.
12.9	FROM ULUNDI P RIGHT TO JOIN I RESERVE LOAD	P702 AND PROCEED TO NTANDAKUWELA RESERVE LOA	DING AND (SANGOYA	T AND TURN RIGHT TO JOIN KING DINIZULU HIGHWAY, TURN OFF LOADING ALONG THE ROAD, PROCEED TO MANEKWANE INE RESERVE LOADING AND OFF LOADING AND OFF LOADING IE ROUTE.
12.10	FROM ULUNDI-F WITH P702 AND			ET AND TURN RIGHT TO JOIN KING DINIZULU AND TURN RIGHT NG THE ROAD, PASS WELA PRIMARY SCHOOL AND TURN BACK
12.11	FROM ULUNDI -	20 - ULUNDI TO ZONDELA (LOCAL) PLAZA TAXI RANK TURN LEFT TO JOIN PRINCESS MAGO IDE STREET, PASS KING MAGEBA PUBLIC SCHOOL AND	DGO AND TI BACK TO L	URN LEFT TO JOIN KING ZWELITHINI ROAD, AND TURN RIGHT TO JLUNDIPLAZA TAXI RANK WITH SAME ROUTE.
12.12	FROM ULUNDI – KING CETSHWA		GAYE PRIM	ET, AND TURN LEFT TO JOIN KING DINIZULU, TURN LEFT TO JOIN ARY SCHOOL AND PASS THOKOZA STORE LOADING AND OFF WITH SAME ROUTE TO ULUNDI-PLAZA TAXI RANK.
12.13	FROM ULUNDI-F			T AND TURN LEFT TO JOIN KING DINIZULU AND TURN LEFT TO SACK TO JOIN P700 TOWARDS EZIHLABENI RESERVE AND BACK TO

		transport	GAZETTE
2		Department:	
		Transport	REGION: ALL
	SUBILITIES SUBIL	Province of KwaZulu-Natal	REGION, ALL
12.14	FROM ULUNDI - NQUNQE PRIMA THE ROAD AND TURN BACK TO DINDI RESERVE LOADING ALON LOADING AND (LOADING ALON	RY SCHOOL, PASS MLABA TRIBAL AUTH TURN BACK TO P700 TURN LEFT TO KW/ P700, TURN LEFT TO NTABANKULU RESE WITH P700 LOADING AND OFF LOADING G THE ROAD AND TURN BACK TO P700 PJ FF LOADING ALONG THE ROAD AND TUR	PRINCESS MAGOGO AND TURN LEFT TO JOIN KING CETSHWAYO HIGHWAY \P700 PASS ORITY SCHOOL, TURN LEFT TO NTILINGWE RESERVE LOADING AND OFF LOADING ALONG ATHUTHU, PROCEED TO NKONJANE LOADING AND OFF LOADING ALONG THE ROAD, AND RVE LOADING AND OFF LOADING ALONG THE ROAD. TURN BACK TO P700 PROCEED TO ALONG THE ROAD, TURN RIGHT WITH D1702 TO NJOMELWANE RESERVE LOADING AND OFF ROCEED AND PASS NHLUNGWANE HIGH SCHOOL TURN LEFT TO ZILULWANE RESERVE NN BACK TO P700 TURN RIGHT WITH D1733 TO NQULWANE RESERVE LOADING AND OFF ED AND TURN LEFT WITH HLUSHWANA PRIMARY SCHOOL TO BHEKIMBAZO RESERVE AND DUTE.
12.15	FROM ULUNDI F	16 - ULUNDI TO OKHUKHO (LOCAL) PLAZA TAXI RANK TURN RIGHT TO JOIN P ETSHWAYO'P700 PASS MGABABA RESEI DI PLAZA TAXI RANK USING THE SAME R(RINCESS MAGOGO STREET, AND TURN LEFT TO JOIN KING DINIZULU HIGHWAY AND TURN RVE LOADING AND OFF LOADING ALONG THE ROAD PROCEED TO OKHUKHO MINE AND TURN DUTE.
12.16	FROM ULUNDI F	RESERVE LOADING AND OFF LOADING AL	RINCESS MAGOGO STREET AND TURN LEFT TO KING CETSHWAYOIP700 AND TURN RIGHT ONG THE ROAD PASS TSHENILOLWAZI SCHOOL PROCEED TO DUMANENI AND PASS OOL AND TURN BACK TO ULUNDI-PLAZA TAXI RANK USING THE SAME ROUTE.
12.17	FROM ULUNDI-F	YO AND TURN LEFT WITH D1700 PROCE	ESS MAGOGO STREET AND TURN LEFT TO KING DINIZULU HIGHWAY AND TURN LEFT TO ED TO HLOPHEKHULU TURN RIGHT TO D1715 PASS KWAGUIMA STORE AND TURN BACK AND CK TO ULUNDI-PLAZA TAXI RANK USING THE SAME ROUTE.
12.18	FROM ULUNDI F HIGHWAY PROC LOADING AND C P52(R66 AND TU TO EZIMFABENI ROAD, PROCEE LOADING ALON THULASIZWE R HOSPITAL AND	SEED TO JOIN P522, PROCEED TO MADAK OFF LOADING ALONG THE ROAD, PROCEI IRN LEFT WITH P487 TO KWACEZA PRO RESERVE LOADING AND OFF LOADING / D TO DAMBA RESERVE LOADING AND OF G THE ROAD, PROCEED TO KWA BRUSH F SERVE LOADING AND OFF LOADING ALC	IGHT TO JOIN PRINCESS MAGOGO STREET AND TURN RIGHT TO JOIN KING DINUZULU A RESERVE LOADING AND OFF LOADING ALONG THE ROAD, PROCEED TO NDINDE RESERVE ED TO MAME RESERVE, LOADING AND OFF LOADING ALONG THE ROAD PROCEED WITH IGEED TO PHANGODE RESERVE LOADING AND OFF LOADIND ALONG THE ROAD, PROCEED ALONG THE ROAD,PROCEED TO DLABANE RESERVE LOADING AND OFF LOADING ALONG THE FLOADING ALONG THE ROAD, PROCEED TO NHLONGA RESERVE LOADING AND OFF RESERVE LOADING AND OFF LOADING AND OFF RESERVE LOADING AND OFF LOADING ALONG THE ROAD, PROCEED ONG THE ROAD, PROCEED TO NHLONGA RESERVE LOADING AND OFF RESERVE LOADING AND OFF LOADING ALONG THE ROAD, ROCEED TO MPHONGOZINI SCHOOL LOADING AND OFF LOADING ALONG THE ROAD AND BACK TO
12.19	FROM ULUNDI- LEFT TO JOIN P KWAMAHLEZA F TO JOIN P704,F OGODWENI RES TURN BACK WI	244 AND PROCEED PASS NKONJENI ARE RESERVE AND TURN RIGHT TO JOIN 2292 ROCEED AND PASS IDLEBE STORE AND SERVE PROCEED TO D1718 AND TURN F	AL) INCESS MAGOGO STREET AND TURN RIGHT TO JOIN KING DINIZULU HIGHWAY AND TURN IACESS MAGOGO STREET AND TURN RIGHT TO JOIN P704 PROCEED TO PROCEED TO GOQO RESERVE, PROCEED TO KWANGENETSHENI RESERVE AND TURN BACK TURN RIGHT TO D1718, PASS IDLEBE SCHOOL AND TURN RIGHT WITH 2293 PROCEED TO RIGHT WITH P704 PASS MWELASE PRIMARY SCHOOL PROCEED TO MLOVU RESERVE AND I SITETEMU RESERVE LOADING AND OFF LOADING ALONG THE ROAD AND TURN BACK TO
12.20	FROM ULUNDI F TO P522 PASS N ROAD PROCEE LOADING AND O	NDINDE RESERVE PROCEED PASS KWAM D PASS SONKESHANA PRIMARY SCHOOI OFF LOADING ALONG THE ROAD PROCEE	RINCESS MAGOGO STREET AND TURN RIGHT TO JOIN KING DINIZULU HIGHWAY PROCEED IAME TURN LEFT WITH D1820 TO OSUTU RESERVE LOADING AND OFF LOADING ALONG THE LOADING AND OFF LOADING ALONG THE ROAD ,PROCEED AND PASS OSUTHU SCHOOL ID AND PASS QUEEN KAMSWELI SCHOOL LOADING AND OFF LOADING ALONG THE ROAD FF LOADING ALONG THE ROAD AND TURN BACK TO ULUNDI PLAZA TAXI RANK USING THE
12.21	FROM ULUNDI F TURN RIGHT TO LANDULWAZI P) JOIN R34 LOADING AND OFF LOADING A RIMARY SCHOOL AND PROCEED TO ESIG RIMARY SCHOOL LOADING AND OFF LOA	DIN PRINCESS MAGOGO STREET AND TURN LEFT TO JOIN KING DINIZULU HIGHWAY AND LONG THE ROAD PROCEED AND PASS MAKHOSINI RESERVE AND TURN RIGHT TO IODIPHOLA RESERVE LOADING AND OFF LOADING ALONG THE ROAD, PROCEED AND PASS DING ALONG THE ROAD AND TURN BACK TO ULUNDI PLAZA TAXI RANK USING THE SAME
12.22	FROM ULUNDI F PROCEED TO U PROCEED AND STORE LOADIN LOADING ALON PENTECOSTAL	LUNDI 19 WITH P52 AND TURN RIGHT TO CROSS MAPHOMA BRIDGE PASS MPOFA G AND OFF LOADING ALONG THE ROAD F G THE ROAD AND TURN LEFT PASS MPUI CHURCH LOADING AND OFF LOADING AL	DIN PRINCESS MAGOGO STREET AND TURN LEFT TO JOIN KING DINIZULU HIGHWAY JOIN R34, PROCEED TO EMAKHOSINI RESERVE LOADING AND OFF LOADING ALONG THE ZANA CRÈCHE PROCEED TO P47 AND TURN RIGHT TO DENNY DALTON PASS MDUMEZWENI PROCEED AND TURN RIGHT WITH PASS BUHLEBELANGA SCHOOL LOADING AND OFF NGAMHLOPHE POLICE STATION LOADING AND OFF LOADING ALONG THE ROAD PASS ONG THE ROAD PROCEED WITH D 3142 LOADING AND OFF LOADING ALONG THE ROAD AND RVE AND TURN BACK TO ULUNDI-PLAZA TAXI RANK USING THE SAME ROUTE.
12.23	FROM ULUNDI - PROCEED TO U OFF LOADING A PROCEED TO P	LUNDI 19 WITH R 66 TO JOIN R34 PASS E LONG THE ROAD PROCEED WITH P432 T 250,LOADING AND OFF LOADING ALONG	TANCE) JOIN PRINCESS MAGOGO STREET AND TURN LEFT TO JOIN KING DINIZULU HIGHWAY, AND MAKHOSINI RESERVE AND TURN LEFT TO BABANANGO RESERVE WITH P432 LOADING AND O BABANAGO PASS KONINGSDAL FARM PROCEED AND CROSS MPEMBENI BRIDGE THE ROAD TURN RIGHT TO JOIN P48 PROCEED TO BABANANGO LOADING AND OFF LOADING D TO BABANANGO TAXI RANK AND TURN BACK TO ULUNDI –PLAZA TAXI RANK USING THE
12.24	FROM ULUNDI-F TO JOIN P522,P LOADING ALON LEFT TO KWA-C LOADING AND C DAMBA RESER PROCEED TO K LOADING ALON	ROCEED TO MADAKA RESERVE LOADING G THE ROAD, PROCEED TO MAME RESEF EZA PROCEED TO PHANGODE RESERVE DFF LOADING ALONG THE ROAD, PROCEI /E LOADING AND OFF LOADING ALONG T WA-BRUSH RESERVE LOADING AND OFF	RINCESS MAGOGO STREET AND TURN RIGHT TO JOIN KING DINIZULU HIGHWAY PROCEED 5 AND OFF LOADING ALONG THE ROAD, PROCEED TO NDINDE RESERVE LOADING AND OFF 8VE, LOADING AND OFF LOADING ALONG THE ROAD PROCEED WITH P522\ R66 AND TURN LOADING AND OFF LOADING ALONG THE ROAD, PROCEED TO EZIMFABENI RESERVE, 50 TO LABANE RESERVE LOADING AND OFF LOADING ALONG THE ROAD, PROCEED TO HE ROAD, PROCEED TO NHLONGA RESERVE LOADING AND OFF LOADING ALONG THE ROAD, LOADING ALONG THE ROAD, TURN WITH D172 TO THULASIZWE RESERVE LOADING AND OFF RESERVE PROCEED TO P487 TURN RIGHT TO JOIN R34, TURN RIGHT AND PROCEED TO



		transport		GAZETTE
2		Department:		
4		Transport Province of KwaZulu-Natal		REGION: ALL
1)	Application Nur	nber: APP0046540	2)	Gazette Number: LGKZNG28-2021-NOV
3)	Applicant: VP D ID NO. 64062955 Association: MA		4)	Applicant Address: P O BOX 7394 ULUNDI
5)	Existing Licence ID NO. NOT APP	9 Holder: NOT APPLICABLE PLICABLE	6)	3838 Existing Licence Holder Address: NOT APPLICABLE
7)	Type of applicat	ion: ADD AUTHORISATIONS/ROUTES	8)	Operating Licence Number: LGKZN0803000284
9) 11)	Vehicle Type: M Region: ZULUL/		10)	1 X 15 (SEATED) + 0 (STANDING)
12.1	FROM ULUNDI F GUMEDE STREE LOADING AND C	T WHICH BECOMES UMKHULUTSHANE STREET A	ND TURN TO JOIN HE RESERVOIR TA	KING DINIZULU GO STRAIGHT AND TURN LEFT WITH INKOSI P734 ROAD TO NDLOVANE HIGH SCHOOL ROAD.GO STRAIGHT, ANKS TOWARDS MHLAHLANE RESERVE LOADING AND NG THE SAME ROUTE.
12.2	FROM ULUNDI F	G THE ROAD STRAIGHT AND PASS MAQHINGA HIG	H SCHOOL TURN	KING DINIZULU STRAIGHT TO MKHAZANE LOADING AND OFF- RIGHT TOWARDS GODLUMKHONTO PRIMARY SCHOOL AND TURN FURN BACK TO ULUNDI PLAZA TAXI RANK USING THE SAME
12.3	FROM ULUNDI F	28 - ULUNDI TO UNIT A (LOCAL) ILAZA TAXI RANK TURN RIGHT TO JOIN PRINCESS AD TURN LEFT TO JOIN MFOLOZI STREET AND TUF		RN LEFT TO JOIN KING DINIZULU STREET, TURN LEFT TO JOIN IDI PLAZA TAXI RANK USING THE SAME ROUTE.
12.4	FROM ULUNDI F PASS UNIT C LC SECTION D AND	ADING AND OFF LOADING ALONG THE ROAD PAS TURN LEFT TO JOIN DR. DENNIS MADIDE STREET N RIGHT TO JON F.T MDLALOSE STREET LOADING	S, PRINCE DABUL/ PROCEEDING TO	T AND TURN LEFT JOIN KING ZWELITHINI STREET PROCEED AND AMANZI SCHOOL TURN RIGHT TO JOIN KING SHAKA STREET TO EMTHONJANENI STREET LOADING AND OFF LOADING ALONG G ALONG THE ROAD. TURN BACK TO ULUNDI PLAZA TAXI RANK
12.5	FROM ULUNDI F		OOL TURN RIGHT	RN RIGHT TO JOIN KING DINIZULU ROAD LOADING AND OFF TO JOIN P702 LOADING AND OFF LOADING ALONG THE ROAD (USING THE SAME ROUTE.
12.6	FROM ULUNDI F JOIN P244\MAYI PROCEED TO K LOADING ALON	WANE-MASHONA JUNCTION TURN RIGHT WITH D1 WAPHINDANGENE RESERVE LOADING AND OFF LC	721 TO NKONJENI DADING ALONG TH	ET AND TURN RIGHT TO JOIN KING DINIZULU AND TURN LEFT TO HOSPITAL LOADING AND OFF LOADING ALONG THE ROAD HE ROAD, PROCEED TO KWANGILAZI STORE LOADING AND OFF A AND TURN RIGHT WITH P244 BACK TO ULUNDI PLAZA TAXI
12.7	FROM ULUNDI F	PROCEED TO MHLAHLANE RESERVE LOADING AN	ND OFF LOADING	T AND TURN RIGHT TO JOIN KING DINIZULU STREET AND TURN ALONG THE ROAD, PASS THWASANE HIGH SCHOOL PROCEED TO BACK TO ULUNDI PLAZA TAXI RANK USING THE SAME ROUTES.
12.8	FROM ULUNDI F RIGHT TO JOIN ROAD AND PRO ALONG THE RO LOMO RESERVE PROCEED WITH	P702 PROCEED AND PASS MASHONA, PASS ST FR CEED TO XOLO LOADING AND OFF LOADING ALO' AD AND TURN LEFT TO XASANA RESERVE LOADIN 2 LOADING AND OFF LOADING ALONG THE ROAD ,	ANSIS, PASS KWA NG THE ROAD PR G AND OFF LOADI PROCEED TO ISIP LOADING ALONG	T AND TURN RIGHT TO JOIN KING DINIZULU HIGHWAY AND TURN VUTHELA RESERVE, LOADING AND OFF LOADING ALONG THE OCEED TO ISPHIVA RESERVELOMO LOADING AND OFF LOADING NG ALONG THE ROAD AND TURN BACK TO P702 PROCEED TO HIVA RESERVE LOADING AND OFF LOADING ALONG THE ROAD THE ROAD AND PASS MTHUNZIWOXOLO SCHOOL PROCEED NDI PLAZA TAXI RANK USING THE SAME ROUTE.
12.9	FROM ULUNDI F RIGHT TO JOIN RESERVE LOAD	P702 AND PROCEED TO NTANDAKUWELA RESERV	E LOADING AND C ED TO SANGOYA	FAND TURN RIGHT TO JOIN KING DINIZULU HIGHWAY, TURN DFF LOADING ALONG THE ROAD, PROCEED TO MANEKWANE VE RESERVE LOADING AND OFF LOADING AND OFF LOADING E ROUTE.
12.10	FROM ULUNDI-F WITH P702 AND			ET AND TURN RIGHT TO JOIN KING DINIZULU AND TURN RIGHT IG THE ROAD, PASS WELA PRIMARY SCHOOL AND TURN BACK
12.11	FROM ULUNDI -	20 - ULUNDI TO ZONDELA (LOCAL) PLAZA TAXI RANK TURN LEFT TO JOIN PRINCESS NDE STREET, PASS KING MAGEBA PUBLIC SCHOOI		IRN LEFT TO JOIN KING ZWELITHINI ROAD, AND TURN RIGHT TO LUNDI –PLAZA TAXI RANK WITH SAME ROUTE.
12.12	FROM ULUNDI - KING CETSHWA	YO HIGHWAY\P700 TURN RIGHT TOWARDS THENG	SISANGAYE PRIMA	ET, AND TURN LEFT TO JOIN KING DINIZULU, TURN LEFT TO JOIN RY SCHOOL AND PASS THOKOZA STORE LOADING AND OFF WITH SAME ROUTE TO ULUNDI-PLAZA TAXI RANK.
12.13	FROM ULUNDI-F	18 - ULUNDI TO EZIHLABENI (LOCAL) LAZA TAXI RANK TURN RIGHT TO JOIN PRINCESS HWAYOIP700 PASS ONDINI MUSEUM TURN LEFT 1 FAXI RANK WITH SAME ROUTE.	MAGOGO STREET TO NDAYINI AND B	T AND TURN LEFT TO JOIN KING DINIZULU AND TURN LEFT TO ACK TO JOIN P700 TOWARDS EZIHLABENI RESERVE AND BACK TO

		transport		GAZETTE
235		Department:		-
		Transport		LGKZNG28-2021-NOV
	Staticular Static	Province of KwaZulu-Natal		REGION: ALL
12.14	FROM ULUNDI - NQUNQE PRIMA THE ROAD AND TURN BACK TO DINDI RESERVE LOADING ALONG LOADING AND C LOADING ALONG	RY SCHOOL, PASS MLABA TRIBAL AUTH TURN BACK TO P700 TURN LEFT TO KW/ P700, TURN LEFT TO NTABANKULU RESE WITH P700 LOADING AND OFF LOADING S THE ROAD AND TURN BACK TO P700 PI FF LOADING ALONG THE ROAD AND TUF	THUTHU, PROCEED TO NKONJANE LOADING RVE LOADING AND OFF LOADING ALONG THI ALONG THE ROAD, TURN RIGHT WITH D1702 ROCEED AND PASS NHLUNGWANE HIGH SCP RN BACK TO P700 TURN RIGHT WITH D1733 T D AND TURN LEFT WITH HLUSHWANA PRIMY	RESERVE LOADING AND OFF LOADING ALONG 3 AND OFF LOADING ALONG THE ROAD, AND E ROAD. TURN BACK TO P700 PROCEED TO TO NJOMELWANE RESERVE LOADING AND OFF HOOL TURN LEFT TO ZILULWANE RESERVE
12.15	FROM ULUNDI P LEFT TO KING C		RVE LOADING AND OFF LOADING ALONG THE	T TO JOIN KING DINIZULU HIGHWAY AND TURN E ROAD PROCEED TO OKHUKHO MINE AND TURN
12.16	FROM ULUNDI P TO DUMANENI F	RESERVE LOADING AND OFF LOADING AL	RINCESS MAGOGO STREET AND TURN LEFT ONG THE ROAD PASS TSHENILOLWAZI SCH JOL AND TURN BACK TO ULUNDI-PLAZA TAXI	
12.17	FROM ULUNDI-F KING CETSHWA	YO AND TURN LEFT WITH D1700 PROCEE	ESS MAGOGO STREET AND TURN LEFT TO K ED TO HLOPHEKHULU TURN RIGHT TO D1715 X: TO ULUNDI-PLAZA TAXI RANK USING THE	PASS KWAGIJIMA STORE AND TURN BACK AND
12.18	FROM ULUNDI F HIGHWAY PROC LOADING AND C P52/R66 AND TU TO EZIMFABENI ROAD, PROCEE LOADING ALONG THULASIZWE RE HOSPITAL AND	IEED TO JOIN P522, PROCEED TO MADAK IFF LOADING ALONG THE ROAD, PROCEI RN LEFT WITH P487 TO KWACEZA PRO RESERVE LOADING AND OFF LOADING / D TO DAMBA RESERVE LOADING AND OF 3 THE ROAD, PROCEED TO KWA BRUSH F SERVE LOADING AND OFF LOADING ALO	ED TO MAME RESERVE, LOADING AND OFF L CEED TO PHANGODE RESERVE LOADING AN LONG THE ROAD,PROCEED TO DLABANE RE FF LOADING ALONG THE ROAD, PROCEED TO RESERVE LOADING AND OFF LOADING ALONI NIG THE ROAD, PROCEED TO KWADUVELA F	DNG THE ROAD, PROCEED TO NDINDE RESERVE OADING ALONG THE ROAD PROCEED WITH 10 OFF LOADIND ALONG THE ROAD, PROCEED SSERVE LOADING AND OFF LOADING ALONG THE 0 NHLONGA RESERVE LOADING AND OFF G THE ROAD, TURN WITH D1722 TO
12.19	FROM ULUNDI-T LEFT TO JOIN P KWAMAHLEZA F TO JOIN P704,P OGODWENI RES TURN BACK WIT	244 AND PROCEED PASS NKONJENI ARE RESERVE AND TURN RIGHT TO JOIN 2292 ROCEED AND PASS IDLEBE STORE AND RERVE PROCEED TO D1718 AND TURN F	INCESS MAGOGO STREET AND TURN RIGHT A, AND PROCEED TO MHLAHLANE RESERVE ,PROCEED TO GOQO RESERVE, PROCEED T TURN RIGHT TO D1718 ,PASS IDLEBE SCHOO RIGHT WITH P704 PASS MWELASE PRIMARY S	TO JOIN KING DINIZULU HIGHWAY AND TURN AND TURN RIGHT TO JOIN P704 PROCEED TO O KWANGENETSHENI RESERVE AND TURN BACK DL AND TURN RIGHT WITH 2293 PROCEED TO SCHOOL PROCEED TO MLOVU RESERVE AND DADING ALONG THE ROAD AND TURN BACK TO
12.20	FROM ULUNDI P TO P522 PASS N ROAD PROCEE LOADING AND C	IDINDE RESERVE PROCEED PASS KWAM D PASS SONKESHANA PRIMARY SCHOOI IFF LOADING ALONG THE ROAD PROCEE	AME TURN LEFT WITH D1820 TO OSUTU RES LOADING AND OFF LOADING ALONG THE RUDAND PASS QUEEN KAMSWELI SCHOOL LO	T TO JOIN KING DINIZULU HIGHWAY PROCEED SERVE LOADING AND OFF LOADING ALONG THE OAD ,PROCEED AND PASS OSUTHU SCHOOL ADING AND OFF LOADING ALONG THE ROAD ACK TO ULUNDI PLAZA TAXI RANK USING THE
12.21	FROM ULUNDI P TURN RIGHT TO LANDULWAZI PF	JOIN R34 LOADING AND OFF LOADING A RIMARY SCHOOL AND PROCEED TO ESIG RIMARY SCHOOL LOADING AND OFF LOA		
12.22	FROM ULUNDI P PROCEED TO UI PROCEED AND STORE LOADING LOADING ALONG PENTECOSTAL	LUNDI 19 WITH P52 AND TURN RIGHT TO CROSS MAPHOMA BRIDGE PASS MPOFA 6 AND OFF LOADING ALONG THE ROAD F 3 THE ROAD AND TURN LEFT PASS MPUI CHURCH LOADING AND OFF LOADING AL	ZANA CRÈCHE PROCEED TO P47 AND TURN PROCEED AND TURN RIGHT WITH PASS BUHL NGAMHLOPHE POLICE STATION LOADING AN	VE LOADING AND OFF LOADING ALONG THE RIGHT TO DENNY DALTON PASS MDUMEZWENI LEBELANGA SCHOOL LOADING AND OFF ID OFF LOADING ALONG THE ROAD PASS DING AND OFF LOADING ALONG THE ROAD AND
12.23	FROM ULUNDI – PROCEED TO UI OFF LOADING A PROCEED TO P ALONG THE RO SAME ROUTE.	LUNDI 19 WITH R 66 TO JOIN R34 PASS E LONG THE ROAD PROCEED WITH P432 T 250,LOADING AND OFF LOADING ALONG AD,PASS BABANANGO VILLAGE PROCEE	JOIN PRINCESS MAGOGO STREET AND TURI WAKHOSINI RESERVE AND TURN LEFT TO BA O BABANAGO PASS KONINGSDAL FARM PR THE ROAD TURN RIGHT TO JOIN P48 PROCEI D TO BABANANGO TAXI RANK AND TURN BA	N LEFT TO JOIN KING DINIZULU HIGHWAY, AND BAANANGO RESERVE WITH P432 LOADING AND OCEED AND CROSS MPEMBENI BRIDGE ED TO BABANANGO LOADING AND OFF LOADING CK TO ULUNDI –PLAZA TAXI RANK USING THE
12.24	FROM ULUNDI-F TO JOIN P522,PF LOADING ALON(LEFT TO KWA-C LOADING AND C DAMBA RESERV PROCEED TO K LOADING ALON(ROCEED TO MADAKA RESERVE LOADING 3 THE ROAD, PROCEED TO MAME RESEF EZA PROCEED TO PHANGODE RESERVE IFF LOADING ALONG THE ROAD, PROCEI 12 LOADING AND OFF LOADING ALONG T WA-BRUSH RESERVE LOADING AND OFF	RINCESS MAGOĞO STREET AND TURN RIGH AND OFF LOADING ALONG THE ROAD, PRO IVE, LOADING AND OFF LOADING ALONG THE LOADING AND OFF LOADING ALONG THE RC ED TO DLABANE RESERVE LOADING AND OFI HE ROAD, PROCEED TO NHLONGA RESERVE LOADING ALONG THE ROAD, TURN RIGHT RESERVE PROCEED TO P487 TURN RIGHT	IT TO JOIN KING DINIZULU HIGHWAY PROCEED CEED TO NDINDE RESERVE LOADING AND OFF E ROAD PROCEED WITH P522 R66 AND TURN JAD, PROCEED TO EZIMFABENI RESERVE, F LOADING ALONG THE ROAD, PROCEED TO E LOADING AND OFF LOADING ALONG THE ROAD, 72 TO THULASIZWE RESERVE LOADING AND OFF TO JOIN R34 ,TURN RIGHT AND PROCEED TO

		transport Department: Transport Province of KwaZulu-Nat	al GAZETTE LGKZNG28-2021-NOV REGION: ALL
12.25	FROM ULUNDI 1 JOIN P522 PRO PROCEED TO F PROCEED TO T PROCEED TO T RIGHT TO JOIN VOLKRUST PRO	CEED TO MADAKA RESERVE, PROCE PHANGODE RESERVE, PROCEED TO HLONGA RESERVE, PROCEED TO KV HULASIZWE/CEZA HOSPITAL, PROCE R34, AND TURN RIGHT TOWARDS VF CEED TO R23, PROCEED TO N3, PRO	HANNESBURG (LONG DISTANCE) VCESS MAGOGO STREET AND TURN RIGHT TO JOIN KING DINIZULU HIGHWAY AND TURN LEFT TO ED TO MAME RESERVE, PROCEED WITH P522/R66 AND TURN LEFT TO P487 TO KWACEZA EZIMFABENI RESERVE, PROCEED TO DLABANE RESERVE PROCEED, TO DAMBA RESERVE VABRUSH RESERVE, TURN WITH D1722 TO RESERVE, PROCEED TO KWADUVELA RESERVE ED TO MHONGOZINI SCHOOL PROCEED TO KWADUVELA LOADING PROCEED TO P487, TURN XYHEID, AND TURN LEFT TO JOIN R33 TURN RIGHT PROCEED TO JOIN N11 PROCEED TO DO MPOCED TO JOIN R35 TURN RIGHT PROCEED TO JOIN N11 PROCEED TO DO 2 PROCEED TO JOIN RISSIK STREET PROCEED TO PARK CITY RANK, LOADING AND TO ULUNDI USING THE SAME ROUTE.
12.26	FROM ULUNDI F		IN PRINCESS MAGOGO STREET AND TURN LEFT TO JOIN KING DINUZULU AND TURN LEFT TO I PROCEED TO DUMANENI RESERVE LOADING AND OFFLOADING AND BACK THROUGH THE SAME
12.27	FROM ULUNDI 1 ULUNDI 19 AND	TURN RIGHT TO JOIN R34 PROCEED	ANCE) VCESS MAGOGO AND TURN LEFT TO JOIN KING DINIZULU HIGHWAY JOIN R66, PROCEED TO AND TURN LEFT TO JOIN R33, TURN LEFT AND PROCEED WITH R33 TO DUNDEE AND TURN RIGHT K TO ULUNDI USING THE SAME ROUTE.
12.28	FROM ULUNDI F JOIN R34 PROC LEFT TO JOIN P	EED AND TURN LEFT TO JOIN R 33 A 483 TURN LEFT TO JOIN N11 TURN R	DISTANCE) JIN PRINCESS MAGOGO TURN LEFT TO JOIN KING DINUZULU HIGHWAY JOIN R66 TURN RIGHT TO ND TURN LEFT PROCEED AND TURN RIGHT AT BLOOD RIVER INTERSECTION, PROCEED TURN IGHT TO JOIN ALLEN STREET JOIN MURCHISON STREET AND TURN TO NEWCASTLE TAXI RANK 8, PICK UP PASSENGERS AND RETURN TO ULUNDI USING THE SAME ROUTE.
12.29	FROM ULUNDI 1 19 TURN RIGHT	TO JOIN R34, PROCEED TO R33, PRO	ISTANCE) INCESS MAGOGO_STREET, TURN LEFT_TO JOIN KING DINUZULU HIGHWAY, PROCEED TO ULUNDI OCEED TO DUNDEE PROCEED TO R602, PROCEED TO N11 BECOMING NEWCASTLE ROAD, REET OFF LOADING AND LOADING AND BACK TO ULUNDI USING THE SAME ROUTE.

1		transport		GAZETTE
2		Department:		
1		Transport		LGKZNG28-2021-NOV
	Allowing - Staff	Province of KwaZulu-Natal		REGION: ALL
1)	Application Nun	nber: APP0046543	2)	Gazette Number: LGKZNG28-2021-NOV
3)	Applicant: VP D ID NO. 64062955 Association: MA		4)	Applicant Address: P O BOX 7394 ULUNDI
5)	Existing Licence ID NO. NOT APF	9 Holder: NOT APPLICABLE PLICABLE	6)	3838 Existing Licence Holder Address: NOT APPLICABLE
7)	Type of applicat	ion: ADD AUTHORISATIONS/ROUTES	8)	Operating Licence Number: LGKZN0803000969
9)	Vehicle Type: M	INIBUS	10)	1 X 15 (SEATED) + 0 (STANDING)
11)	Region: ZULULA	ND		
12.1	FROM ULUNDI P GUMEDE STREE LOADING AND C	30 - ULUNDI TO MABEDLANA (LOCAL) LAZA TAXI RANK TURN RIGHT TO JOIN PRINCESS MAGO IT WHICH BECOMES UMKHULUTSHANE STREET AND TUP FFLOADING ALONG THE ROAD, TURN RIGHT ON THE RE .ONG THE ROAD AND TURN BACK TO ULUNDI PLAZA TAX	RN TO JOIN SERVOIR 1	
12.2	FROM ULUNDI P	G THE ROAD STRAIGHT AND PASS MAQHINGA HIGH SCH	OOL TURN	S KING DINIZULU STRAIGHT TO MKHAZANE LOADING AND OFF- I RIGHT TOWARDS GODLUMKHONTO PRIMARY SCHOOL AND TURN TURN BACK TO ULUNDI PLAZA TAXI RANK USING THE SAME
12.3	FROM ULUNDI P	28 - ULUNDI TO UNIT A (LOCAL) LAZA TAXI RANK TURN RIGHT TO JOIN PRINCESS MAGO AD TURN LEFT TO JOIN MFOLOZI STREET AND TURN BAC		JRN LEFT TO JOIN KING DINIZULU STREET, TURN LEFT TO JOIN NDI PLAZA TAXI RANK USING THE SAME ROUTE.
12.4	FROM ULUNDI P PASS UNIT C LC SECTION D AND	ADING AND OFF LOADING ALONG THE ROAD PASS, PRIN TURN LEFT TO JOIN DR. DENNIS MADIDE STREET PROC N RIGHT TO JON F.T MDLALOSE STREET LOADING AND C	ICE DABUL	ET AND TURN LEFT JOIN KING ZWELITHINI STREET PROCEED AND AMANZI SCHOOL TURN RIGHT TO JOIN KING SHAKA STREET TO D EMTHONJANENI STREET LOADING AND OFF LOADING ALONG NG ALONG THE ROAD. TURN BACK TO ULUNDI PLAZA TAXI RANK
12.5	FROM ULUNDI P		JRN RIGHT	JRN RIGHT TO JOIN KING DINIZULU ROAD LOADING AND OFF TO JOIN P702 LOADING AND OFF LOADING ALONG THE ROAD IK USING THE SAME ROUTE.
12.6	KZPRERC2797275 - ULUNDI TO NKONJENI (LOCAL) FROM ULUNDI PLAZA TAXI RANK TURN RIGHT TO JOIN PRINCESS MAGOGO STREET AND TURN RIGHT TO JOIN KING DINIZULU AND TURN LEFT TO JOIN P244/MAYIWANE-MASHONA JUNCTION TURN RIGHT WITH D1721 TO NKONJENI HOSPITAL LOADING AND OFF LOADING ALONG THE ROAD PROCEED TO KWAPHINDANGENE RESERVE LOADING AND OFF LOADING ALONG THE ROAD, PROCEED TO KWAPHILDANGENE RESERVE LOADING AND OFF LOADING ALONG THE ROAD, PROCEED WITH D1717 TO VEZUNYAWO AND NOMDIYA AND TURN RIGHT WITH P244 BACK TO ULUNDI PLAZA TAXI RANK USING THE SAME ROUTE.			II HOSPITAL LOADING AND OFF LOADING ALONG THE ROAD HE ROAD, PROCEED TO KWANGILAZI STORE LOADING AND OFF
12.7	FROM ULUNDI P LEFT WITH P244	PROCEED TO MHLAHLANE RESERVE LOADING AND OFF	LOADING	T AND TURN RIGHT TO JOIN KING DINIZULU STREET AND TURN ALONG THE ROAD,PASS THWASANE HIGH SCHOOL PROCEED TO I BACK TO ULUNDI PLAZA TAXI RANK USING THE SAME ROUTES.
12.8	FROM ULUNDI F RIGHT TO JOIN ROAD AND PRO ALONG THE RO/ LOMO RESERVE PROCEED WITH	2702 PROCEED AND PASS MASHONA, PASS ST FRANSIS CEED TO XOLO LOADING AND OFF LOADING ALONG THI AD AND TURN LEFT TO XASANA RESERVE LOADING AND E LOADING AND OFF LOADING ALONG THE ROAD ,PROCE	, PASS KW E ROAD PI OFF LOAD EED TO ISIF NG ALONG	ET AND TURN RIGHT TO JOIN KING DINIZULU HIGHWAY AND TURN AVUTHELA RESERVE, LOADING AND OFF LOADING ALONG THE ROCEED TO ISPHIVA RESERVELOMO LOADING AND OFF LOADING NING ALONG THE ROAD AND TURN BACK TO P702 PROCEED TO HIVA RESERVE LOADING AND OFF LOADING ALONG THE ROAD THE ROAD AND PASS MTHUNZWOXOLO SCHOOL PROCEED UNDI PLAZA TAXI RANK USING THE SAME ROUTE.
12.9	FROM ULUNDI P RIGHT TO JOIN RESERVE LOAD	P702 AND PROCEED TO NTANDAKUWELA RESERVE LOAI	DING AND SANGOYA	T AND TURN RIGHT TO JOIN KING DINIZULU HIGHWAY, TURN OFF LOADING ALONG THE ROAD, PROCEED TO MANEKWANE NE RESERVE LOADING AND OFF LOADING AND OFF LOADING JE ROUTE.
12.10	FROM ULUNDI-F WITH P702 AND WITH SAME ROU	TURN RIGHT TO WELA RESERVE LOADING AND OFF LOA JTE TO ULUNDI-PLAZA TAXI RANK.		EET AND TURN RIGHT TO JOIN KING DINIZULU AND TURN RIGHT NG THE ROAD, PASS WELA PRIMARY SCHOOL AND TURN BACK
12.11	FROM ULUNDI -	20 - ULUNDI TO ZONDELA (LOCAL) PLAZA TAXI RANK TURN LEFT TO JOIN PRINCESS MAGC IDE STREET, PASS KING MAGEBA PUBLIC SCHOOL AND	GO AND T BACK TO L	URN LEFT TO JOIN KING ZWELITHINI ROAD, AND TURN RIGHT TO JLUNDI –PLAZA TAXI RANK WITH SAME ROUTE.
12.12	KZPRERC2797569 - ULUNDI TO THOKOZA (LOCAL) FROM ULUNDI – PLAZA TAXI RANK TURN RIGHT TO JOIN PRINCESS MAGOGO STREET, AND TURN LEFT TO JOIN KING DINIZULU, TURN LEFT TO JOIN KING CETSHWAYO HIGHWAYIYOTO TURN RIGHT TOWARDS THENGISANGAYE PRIMARY SCHOOL AND PASS THOKOZA STORE LOADING AND OFF LOADING ALONG THE ROAD PROCEED TO THOKOZA RESERVE AND RETURN BACK WITH SAME ROUTE TO ULUNDI-PLAZA TAXI RANK.			
12.13	FROM ULUNDI-F			ET AND TURN LEFT TO JOIN KING DINIZULU AND TURN LEFT TO BACK TO JOIN P700 TOWARDS EZIHLABENI RESERVE AND BACK TO

		transport Department: Transport Province of KwaZulu-Natal		GAZETTE LGKZNG28-2021-NOV REGION: ALL
12.14	FROM ULUNDI - NQUNQE PRIMA THE ROAD AND TURN BACK TO DINDI RESERVE LOADING ALON LOADING AND C LOADING ALON	67 - ULUNDI TO NHLUNGWANE (LOCAL) PLAZA TAXI RANK TURN RIGHT TO JOIN PRI XRY SCHOOL, PASS MLABA TRIBAL AUTHORI TURN BACK TO P700 TURN LEFT TO KWATH P700, TURN LEFT TO NTABANKULU RESERVE WITH P700 LOADING AND OFF LOADING AL G THE ROAD AND TURN BACK TO P700 PROC DFF LOADING ALONG THE ROAD AND TURN E G THE ROAD AND BACK TO P700 PROCEED A DI-PLAZA TAXI RANK USING THE SAME ROUT	Y SCHOOL, TURN LEFT TO NTILINGWE RE ITHU, PROCEED TO NKONJANE LOADING A LOADING AND OFF LOADING ALONG THE ING THE ROAD, TURN RIGHT WITH D1702 T EED AND PASS NHLUNGWANE HIGH SCHC ACK TO P700 TURN RIGHT WITH D1733 TO ND TURN LEFT WITH HLUSHWANA PRIMAR	SERVE LOADING AND OFF LOADING ALONG AND OFF LOADING ALONG THE ROAD ,AND ROAD. TURN BACK TO P700 PROCEED TO TO NJOMELWANE RESERVE LOADING AND OFF JOL TURN LEFT TO ZILULWANE RESERVE NQULWANE RESERVE LOADING AND OFF
12.15	FROM ULUNDI F		LOADING AND OFF LOADING ALONG THE F	TO JOIN KING DINIZULU HIGHWAY AND TURN ROAD PROCEED TO OKHUKHO MINE AND TURN
12.16	FROM ULUNDI F	65 - ULUNDI TO DUMANENI (LOCAL) LAZA TAXI RANK TURN RIGHT TO JOIN PRIN RESERVE LOADING AND OFF LOADING ALON ORE AND PROCEED TO EKUJULENI SCHOOL	G THE ROAD PASS TSHENILOLWAZI SCHOO	
12.17	FROM ULUNDI-F	14 - ULUNDI TO HLOPHEKHULU (LOCAL) PLAZA TAXI RANK TURN RIGHT TO PRINCESS IYO AND TURN LEFT WITH D1700 PROCEED 1 HLOPHEKHULU RESERVE AND TURN BACK 1	O HLOPHEKHULU TURN RIGHT TO D1715 P	PASS KWAGIJIMA STORE AND TURN BACK AND
12.18	FROM ULUNDI F HIGHWAY PROC LOADING AND C P52/R66 AND TU TO EZIMFABENI ROAD, PROCEE LOADING ALON THULASIZWE R HOSPITAL AND	DFF LOADING ALONG THE ROAD, PROCEED T JRN LEFT WITH P487 TO KWACEZA PROCEI RESERVE LOADING AND OFF LOADING ALO D TO DAMBA RESERVE LOADING AND OFF L G THE ROAD, PROCEED TO KWA BRUSH RES ESERVE LOADING AND OFF LOADING ALONG	ESERVE LOADING AND OFF LOADING ALON O MAME RESERVE, LOADING AND OFF LO. D TO PHANGODE RESERVE LOADING AND NG THE ROAD, PROCEED TO DLABANE RES DADING ALONG THE ROAD, PROCEED TO N ERVE LOADING AND OFF LOADING ALONG THE ROAD, PROCEED TO KWADUVELA RE	NG THE ROAD, PROCEED TO NDINDE RESERVE ADING ALONG THE ROAD PROCEED WITH 0 OFF LOADIND ALONG THE ROAD, PROCEED SERVE LOADING AND OFF LOADING ALONG THE VHLONGA RESERVE LOADING AND OFF THE ROAD, TURN WITH D1722 TO
12.19	FROM ULUNDI- LEFT TO JOIN P KWAMAHLEZA F TO JOIN P704,F OGODWENI RES TURN BACK WI	RESERVE AND TURN RIGHT TO JOIN 2292,PR PROCEED AND PASS IDLEBE STORE AND TUR SERVE PROCEED TO D1718 AND TURN RIGH	ND PROCEED TO MHLAHLANE RESERVE A OCEED TO GOQO RESERVE, PROCEED TO N RIGHT TO D1718, PASS IDLEBE SCHOOL T WITH P704 PASS MWELASE PRIMARY SC	AND TURN RIGHT TO JOIN P704 PROCEED TO KWANGENETSHENI RESERVE AND TURN BACK AND TURN RIGHT WITH 2293 PROCEED TO
12.20	FROM ULUNDI F TO P522 PASS M ROAD PROCEE LOADING AND (E TURN LEFT WITH D1820 TO OSUTU RESE ADING AND OFF LOADING ALONG THE RO/ ND PASS QUEEN KAMSWELI SCHOOL LOAD	DING AND OFF LOADING ALONG THE ROAD
12.21	FROM ULUNDI F TURN RIGHT TO LANDULWAZI P	RIMARY SCHOOL LOADING AND OFF LOADIN	IG THE ROAD PROCEED AND PASS MAKHO PHOLA RESERVE LOADING AND OFF LOAD	DSINI RESERVE AND TURN RIGHT TO DING ALONG THE ROAD, PROCEED AND PASS
12.22	FROM ULUNDI F PROCEED TO U PROCEED AND STORE LOADIN LOADING ALON PENTECOSTAL	G AND OFF LOADING ALONG THE ROAD PRO G THE ROAD AND TURN LEFT PASS MPUNGA	I R34, PROCEED TO EMAKHOSINI RESERV A CRÈCHE PROCEED TO P47 AND TURN RI CEED AND TURN RIGHT WITH PASS BUHLE MHLOPHE POLICE STATION LOADING AND 3 THE ROAD PROCEED WITH D 3142 LOADI	E LOADING AND OFF LOADING ALONG THE IGHT TO DENNY DALTON PASS MDUMEZWENI EBELANGA SCHOOL LOADING AND OFF OFF LOADING ALONG THE ROAD PASS ING AND OFF LOADING ALONG THE ROAD AND
12.23	FROM ULUNDI - PROCEED TO U OFF LOADING A PROCEED TO P	LUNDI 19 WITH R 66 TO JOIN R34 PASS EMA LONG THE ROAD PROCEED WITH P432 TO B 250,LOADING AND OFF LOADING ALONG THE	I PRINCESS MAGOGO STREET AND TURN I HOSINI RESERVE AND TURN LEFT TO BAB VBANAGO PASS KONINGSDAL FARM PROC ROAD TURN RIGHT TO JOIN P48 PROCEEL	LEFT TO JOIN KING DINIZULU HIGHWAY, AND IANANGO RESERVE WITH P432 LOADING AND CEED AND CROSS MPEMBENI BRIDGE D TO BABANANGO LOADING AND OFF LOADING K TO ULUNDIPLAZA TAXI RANK USING THE
12.24	FROM ULUNDI-F TO JOIN P522,P LOADING ALON LEFT TO KWA-C LOADING AND C DAMBA RESERV PROCEED TO K LOADING ALON	ROCEED TO MADAKA RESERVE LOADING AN G THE ROAD, PROCEED TO MAME RESERVE EZA PROCEED TO PHANGODE RESERVE LO JFF LOADING ALONG THE ROAD, PROCEED I /E LOADING AND OFF LOADING ALONG THE	CESS MAGGGO STREET AND TURN RIGHT O OFF LOADING ALONG THE ROAD, PROCE LOADING AND OFF LOADING ALONG THE I DING AND OFF LOADING ALONG THE ROA O DLABANE RESERVE LOADING AND OFF ROAD, PROCEED TO NHLONGA RESERVE L DING ALONG THE ROAD, TURN WITH D172 RERVE PROCEED TO P487 TURN RIGHT TO	AD, PROCEED TO EZIMFABENI RESERVE, LOADING ALONG THE ROAD, PROCEED TO .OADING AND OFF LOADING ALONG THE ROAD, 2 TO THULASIZWE RESERVE LOADING AND OFF



		transport		GAZETTE
2		Department:		
4		Transport Province of KwaZulu-Natal		REGION: ALL
1)	Application Nur	nber: APP0046544	2)	Gazette Number: LGKZNG28-2021-NOV
3)	Applicant: VP D ID NO. 64062955 Association: M/		4)	Applicant Address: P O BOX 7394 ULUNDI
5)	Existing Licenc ID NO. NOT APP	e Holder: NOT APPLICABLE PLICABLE	6)	3838 Existing Licence Holder Address: NOT APPLICABLE
7)	Type of applica	tion: ADD AUTHORISATIONS/ROUTES	8)	Operating Licence Number: LGKZN0803000241
9) 11)	Vehicle Type: N Region: ZULUL		10)	1 X 15 (SEATED) + 0 (STANDING)
12.1	FROM ULUNDI F GUMEDE STREE LOADING AND C	ET WHICH BECOMES UMKHULUTSHANE STREET AN	ND TURN TO JOIN HE RESERVOIR T	KING DINIZULU GO STRAIGHT AND TURN LEFT WITH INKOSI P734 ROAD TO NDLOVANE HIGH SCHOOL ROAD.GO STRAIGHT, ANKS TOWARDS MHLAHLANE RESERVE LOADING AND NG THE SAME ROUTE.
12.2	FROM ULUNDI F	G THE ROAD STRAIGHT AND PASS MAQHINGA HIGI	H SCHOOL TURN	KING DINIZULU STRAIGHT TO MKHAZANE LOADING AND OFF- RIGHT TOWARDS GODLUMKHONTO PRIMARY SCHOOL AND TURN FURN BACK TO ULUNDI PLAZA TAXI RANK USING THE SAME
12.3	FROM ULUNDI F	28 - ULUNDI TO UNIT A (LOCAL) PLAZA TAXI RANK TURN RIGHT TO JOIN PRINCESS AD TURN LEFT TO JOIN MFOLOZI STREET AND TUF		IRN LEFT TO JOIN KING DINIZULU STREET, TURN LEFT TO JOIN IDI PLAZA TAXI RANK USING THE SAME ROUTE.
12.4	FROM ULUNDI F PASS UNIT C LO SECTION D AND	DADING AND OFF LOADING ALONG THE ROAD PASS TURN LEFT TO JOIN DR. DENNIS MADIDE STREET N RIGHT TO JON F.T MDLALOSE STREET LOADING	5, PRINCE DABUL	T AND TURN LEFT JOIN KING ZWELITHINI STREET PROCEED AND AMANZI SCHOOL TURN RIGHT TO JOIN KING SHAKA STREET TO EMTHONJANENI STREET LOADING AND OFF LOADING ALONG G ALONG THE ROAD. TURN BACK TO ULUNDI PLAZA TAXI RANK
12.5	FROM ULUNDI F		OOL TURN RIGHT	IRN RIGHT TO JOIN KING DINIZULU ROAD LOADING AND OFF TO JOIN P702 LOADING AND OFF LOADING ALONG THE ROAD K USING THE SAME ROUTE.
12.6	KZPRERC2797275 - ULUNDI TO NKONJENI (LOCAL) FROM ULUNDI PLAZA TAXI RANK TURN RIGHT TO JOIN PRINCESS MAGOGO STREET AND TURN RIGHT TO JOIN KING DINIZULU AND TURN LEFT TO JOIN PZ44MAYIWANE-MASHONA JUNCTION TURN RIGHT WITH D1721 TO NKONJENI HOSPITAL LOADING AND OFF LOADING ALONG THE ROAD PROCEED TO KWAPHINDANGENE RESERVE LOADING AND OFF LOADING ALONG THE ROAD, PROCEED TO KWANGILAZI STORE LOADING AND OFF LOADING ALONG THE ROAD, PROCEED WITH D1717 TO VEZUNYAWO AND NOMDIYA AND TURN RIGHT WITH P244 BACK TO ULUNDI PLAZA TAXI RANK USING THE SAME ROUTE.			
12.7	FROM ULUNDI F	PROCEED TO MHLAHLANE RESERVE LOADING AN	ND OFF LOADING	T AND TURN RIGHT TO JOIN KING DINIZULU STREET AND TURN ALONG THE ROAD, PASS THWASANE HIGH SCHOOL PROCEED TO BACK TO ULUNDI PLAZA TAXI RANK USING THE SAME ROUTES.
12.8	FROM ULUNDI F RIGHT TO JOIN ROAD AND PRO ALONG THE RO LOMO RESERVI PROCEED WITH	P702 PROCEED AND PASS MASHONA, PASS ST FR. CEED TO XOLO LOADING AND OFF LOADING ALON AD AND TURN LEFT TO XASANA RESERVE LOADING E LOADING AND OFF LOADING ALONG THE ROAD ,F	ANSIS, PASS KWA NG THE ROAD PR G AND OFF LOADI PROCEED TO ISIP LOADING ALONG	T AND TURN RIGHT TO JOIN KING DINIZULU HIGHWAY AND TURN VUTHELA RESERVE, LOADING AND OFF LOADING ALONG THE IOCEED TO ISPHIVA RESERVELOMO LOADING AND OFF LOADING ING ALONG THE ROAD AND TURN BACK TO P702 PROCEED TO HIVA RESERVE LOADING AND OFF LOADING ALONG THE ROAD THE ROAD AND PASS MTHUNZIWOXOLO SCHOOL PROCEED INDI PLAZA TAXI RANK USING THE SAME ROUTE.
12.9	FROM ULUNDI F RIGHT TO JOIN RESERVE LOAD	P702 AND PROCEED TO NTANDAKUWELA RESERV	E LOADING AND C ED TO SANGOYAI	T AND TURN RIGHT TO JOIN KING DINIZULU HIGHWAY, TURN DFF LOADING ALONG THE ROAD, PROCEED TO MANEKWANE NE RESERVE LOADING AND OFF LOADING AND OFF LOADING E ROUTE.
12.10	KZPRERC2797471 - ULUNDI TO WELA (LOCAL) FROM ULUNDI-PLAZA TAXI RANK TURN RIGHT TO JOIN PRINCESS MAGOOGO STREET AND TURN RIGHT TO JOIN KING DINIZULU AND TURN RIGHT WITH P702 AND TURN RIGHT TO WELA RESERVE LOADING AND OFF LOADING ALONG THE ROAD, PASS WELA PRIMARY SCHOOL AND TURN BACK WITH SAME ROUTE TO ULUNDI-PLAZA TAXI RANK.			
12.11	FROM ULUNDI -	20 - ULUNDI TO ZONDELA (LOCAL) - PLAZA TAXI RANK TURN LEFT TO JOIN PRINCESS NDE STREET, PASS KING MAGEBA PUBLIC SCHOOI		JRN LEFT TO JOIN KING ZWELITHINI ROAD, AND TURN RIGHT TO LUNDI –PLAZA TAXI RANK WITH SAME ROUTE.
12.12				
12.13	FROM ULUNDI-F	18 - ULUNDI TO EZIHLABENI (LOCAL) ?LAZA TAXI RANK TURN RIGHT TO JOIN PRINCESS SHWAYOJP700 PASS ONDINI MUSEUM TURN LEFT T TAXI RANK WITH SAME ROUTE.	MAGOGO STREE O NDAYINI AND B	T AND TURN LEFT TO JOIN KING DINIZULU AND TURN LEFT TO ACK TO JOIN P700 TOWARDS EZIHLABENI RESERVE AND BACK TO

		transport	GAZETTE
25		Department:	
		Transport	
	AND ALLER SAME	Province of KwaZulu-Natal	REGION: ALL
12.14	FROM ULUNDI - NQUNQE PRIMA THE ROAD AND TURN BACK TO DINDI RESERVE LOADING ALONI LOADING AND C LOADING ALONI	RY SCHOOL, PASS MLABA TRIBAL AUTHORI TURN BACK TO P700 TURN LEFT TO KWATHI P700,TURN LEFT TO NTABANKULU RESERVE WITH P700 LOADING AND OFF LOADING ALO 3 THE ROAD AND TURN BACK TO P700 PROC JFF LOADING ALONG THE ROAD AND TURN E	NCESS MAGOGO AND TURN LEFT TO JOIN KING CETSHWAYO HIGHWAY IP700 PASS TY SCHOOL, TURN LEFT TO NTILINGWE RESERVE LOADING AND OFF LOADING ALONG UTHU, PROCEED TO NKONJANE LOADING AND OFF LOADING ALONG THE ROAD, AND LOADING AND OFF LOADING ALONG THE ROAD. TURN BACK TO P700 PROCEED TO NG THE ROAD, TURN RIGHT WITH D1702 TO NJOMELWANE RESERVE LOADING AND OFF EED AND PASS NHLUNGWANE HIGH SCHOOL TURN LEFT TO ZILULWANE RESERVE LACK TO P700 TURN RIGHT WITH D1733 TO NQULWANE RESERVE LOADING AND OFF ND TURN LEFT WITH HLUSHWANA PRIMARY SCHOOL TO BHEKIMBAZO RESERVE AND E.
12.15	FROM ULUNDI F	16 - ULUNDI TO OKHUKHO (LOCAL) LAZA TAXI RANK TURN RIGHT TO JOIN PRIN ETSHWAY0/P700 PASS MGABABA RESERVE J) PLAZA TAXI RANK USING THE SAME ROUT	CESS MAGOGO STREET, AND TURN LEFT TO JOIN KING DINIZULU HIGHWAY AND TURN LOADING AND OFF LOADING ALONG THE ROAD PROCEED TO OKHUKHO MINE AND TURN E.
12.16	FROM ULUNDI F	RESERVE LOADING AND OFF LOADING ALON	CESS MAGOGO STREET AND TURN LEFT TO KING CETSHWAYO\P700 AND TURN RIGHT G THE ROAD PASS TSHENILOLWAZI SCHOOL PROCEED TO DUMANENI AND PASS AND TURN BACK TO ULUNDI-PLAZA TAXI RANK USING THE SAME ROUTE.
12.17	FROM ULUNDI-F	YO AND TURN LEFT WITH D1700 PROCEED T	MAGOGO STREET AND TURN LEFT TO KING DINIZULU HIGHWAY AND TURN LEFT TO O HLOPHEKHULU TURN RIGHT TO D1715 PASS KWAGIJIMA STORE AND TURN BACK AND O LUUNDI-PLAZA TAXI RANK USING THE SAME ROUTE.
12.18	FROM ULUNDI F HIGHWAY PROC LOADING AND C P52/R66 AND TU TO EZIMFABENI ROAD, PROCEE LOADING ALONI THULASIZWE RI HOSPITAL AND	EED TO JOIN P522, PROCEED TO MADAKA R IFF LOADING ALONG THE ROAD, PROCEED T IRN LEFT WITH P48T TO KWACEZA PROCEL RESERVE LOADING AND OFF LOADING ALO D TO DAMBA RESERVE LOADING AND OFF L 3 THE ROAD, PROCEED TO KWA BRUSH RES SERVE LOADING AND OFF LOADING ALONG	T TO JOIN PRINCESS MAGOGO STREET AND TURN RIGHT TO JOIN KING DINUZULU ESERVE LOADING AND OFF LOADING ALONG THE ROAD, PROCEED TO NDINDE RESERVE TO MAME RESERVE, LOADING AND OFF LOADING ALONG THE ROAD PROCEED WITH ED TO PHANGODE RESERVE LOADING AND OFF LOADIND ALONG THE ROAD, PROCEED NG THE ROAD, PROCEED TO DLABANE RESERVE LOADING AND OFF LOADING ALONG THE ADADING ALONG THE ROAD, PROCEED TO NHLONGA RESERVE LOADING AND OFF ERVE LOADING AND OFF LOADING ALONG THE ROAD, TURN WITH D1722 TO THE ROAD, PROCEED TO KWADUVELA RESERVE, AND TURN LEFT TO THULASIZWE TO MPHONGOZINI SCHOOL LOADING AND OFF LOADING ALONG THE ROAD AND BACK TO
12.19	FROM ULUNDI-T LEFT TO JOIN P. KWAMAHLEZA F TO JOIN P704,P OGODWENI RES TURN BACK WIT	244 AND PROCEED PASS NKONJENI AREA, A RESERVE AND TURN RIGHT TO JOIN 2292,PR ROCEED AND PASS IDLEBE STORE AND TUR SERVE PROCEED TO D1718 AND TURN RIGH	ESS MAGOGO STREET AND TURN RIGHT TO JOIN KING DINIZULU HIGHWAY AND TURN ND PROCEED TO MHLAHLANE RESERVE AND TURN RIGHT TO JOIN P704 PROCEED TO OCEED TO GOQO RESERVE, PROCEED TO KWANGENETSHENI RESERVE AND TURN BACK IN RIGHT TO D1718, PASS IDLEBE SCHOOL AND TURN RIGHT WITH 2939 PROCEED TO IT WITH P704 PASS MWELASE PRIMARY SCHOOL PROCEED TO MLOVU RESERVE AND TETEMU RESERVE LOADING AND OFF LOADING ALONG THE ROAD AND TURN BACK TO
12.20	FROM ULUNDI F TO P522 PASS N ROAD PROCEE LOADING AND C	IDINDE RESERVE PROCEED PASS KWAMAMI D PASS SONKESHANA PRIMARY SCHOOL LC PFF LOADING ALONG THE ROAD PROCEED A	CESS MAGOGO STREET AND TURN RIGHT TO JOIN KING DINIZULU HIGHWAY PROCEED E TURN LEFT WITH D1820 TO OSUTU RESERVE LOADING AND OFF LOADING ALONG THE ADING AND OFF LOADING ALONG THE ROAD ,PROCEED AND PASS OSUTHU SCHOOL ND PASS QUEEN KAMSWELI SCHOOL LOADING AND OFF LOADING ALONG THE ROAD OADING ALONG THE ROAD AND TURN BACK TO ULUNDI PLAZA TAXI RANK USING THE
12.21	FROM ULUNDI F TURN RIGHT TO LANDULWAZI P	I JOIN R34 LOADING AND OFF LOADING ALON RIMARY SCHOOL AND PROCEED TO ESIGOD RIMARY SCHOOL LOADING AND OFF LOADIN	PRINCESS MAGOGO STREET AND TURN LEFT TO JOIN KING DINIZULU HIGHWAY AND IG THE ROAD PROCEED AND PASS MAKHOSINI RESERVE AND TURN RIGHT TO PHOLA RESERVE LOADING AND OFF LOADING ALONG THE ROAD, PROCEED AND PASS G ALONG THE ROAD AND TURN BACK TO ULUNDI PLAZA TAXI RANK USING THE SAME
12.22	FROM ULUNDI F PROCEED TO U PROCEED AND STORE LOADING LOADING ALONG PENTECOSTAL	LUNDI 19 WITH P52 AND TURN RIGHT TO JOI CROSS MAPHOMA BRIDGE PASS MPOFAZAN 3 AND OFF LOADING ALONG THE ROAD PRO 3 THE ROAD AND TURN LEFT PASS MPUNGA CHURCH LOADING AND OFF LOADING ALON:	PRINCESS MAGOGO STREET AND TURN LEFT TO JOIN KING DINIZULU HIGHWAY N R34, PROCEED TO EMAKHOSINI RESERVE LOADING AND OFF LOADING ALONG THE A CRÊCHE PROCEED TO P47 AND TURN RIGHT TO DENNY DALTON PASS MDUMEZWENI CEED AND TURN RIGHT WITH PASS BUHLEBELANGA SCHOOL LOADING AND OFF MHLOPHE POLICE STATION LOADING AND OFF LOADING ALONG THE ROAD PASS 3 THE ROAD PROCEED WITH D 3142 LOADING AND OFF LOADING ALONG THE ROAD AND AND TURN BACK TO ULUNDI-PLAZA TAXI RANK USING THE SAME ROUTE.
12.23	FROM ULUNDI – PROCEED TO U OFF LOADING A PROCEED TO P	LUNDI 19 WITH R 66 TO JOIN R34 PASS EMAH LONG THE ROAD PROCEED WITH P432 TO B 250,LOADING AND OFF LOADING ALONG THE	CE) N PRINCESS MAGOGO STREET AND TURN LEFT TO JOIN KING DINIZULU HIGHWAY, AND HOSINI RESERVE AND TURN LEFT TO BABANANGO RESERVE WITH P432 LOADING AND ABANAGO PASS KONINGSDAL FARM PROCEED AND CROSS MPEMBENI BRIDGE ROAD TURN RIGHT TO JOIN P48 PROCEED TO BABANANGO LOADING AND OFF LOADING D BABANANGO TAXI RANK AND TURN BACK TO ULUNDIPLAZA TAXI RANK USING THE
12.24	FROM ULUNDI-F TO JOIN P522,PI LOADING ALONI LEFT TO KWA-C LOADING AND C DAMBA RESERV PROCEED TO K LOADING ALONI	ROCEED TO MADAKA RESERVE LOADING AN 3 THE ROAD, PROCEED TO MAME RESERVE EZA PROCEED TO PHANGODE RESERVE LO. IFF LOADING ALONG THE ROAD, PROCEED T (2 LOADING AND OFF LOADING AND OFF LO. WA-BRUSH RESERVE LOADING AND OFF LO.	CESS MAGOGO STREET AND TURN RIGHT TO JOIN KING DINIZULU HIGHWAY PROCEED D OFF LOADING ALONG THE ROAD, PROCEED TO NDINDE RESERVE LOADING AND OFF LOADING AND OFF LOADING ALONG THE ROAD PROCEED WITH P522\ R66 AND TURN ADING AND OFF LOADING ALONG THE ROAD, PROCEED TO EZIMFABENI RESERVE, O DLABANE RESERVE LOADING AND OFF LOADING ALONG THE ROAD, PROCEED TO ROAD, PROCEED TO NHLONGA RESERVE LOADING AND OFF LOADING ALONG THE ROAD, ADING ALONG THE ROAD, WITH DI72 TO THULASIZWE RESERVE LOADING AND GFF LOADING AND GFF LOADING AND GFF ERVE PROCEED TO P487 TURN WITH DI72 TO THULASIZWE RESERVE LOADING AND OFF COAD, PROCEED TO P487 TURN KIGHT TO JOIN R34, TURN RIGHT AND PROCEED TO

		transport Department: Transport Province of KwaZulu-Nat	al REGION: ALL
12.25	FROM ULUNDI T JOIN P522 PROO PROCEED TO F PROCEED TO N PROCEED TO TI RIGHT TO JOIN VOLKRUST PRO	EED TO MADAKA RESERVE, PROCE HANGODE RESERVE, PROCEED TO HUONGA RESERVE, PROCEED TO KV HULASIZWEVCEZA HOSPITAL, PROCE R34, AND TURN RIGHT TOWARDS VF ICEED TO R23, PROCEED TO N3, PR	IANNESBURG (LONG DISTANCE) ICESS MAGOGO STREET AND TURN RIGHT TO JOIN KING DINIZULU HIGHWAY AND TURN LEFT TO ED TO MAME RESERVE, PROCEED WITH P522/R66 AND TURN LEFT TO P487 TO KWACEZA EZIMFABENI RESERVE, PROCEED TO DLABANE RESERVE PROCEED TO DAMBA RESERVE VABRUSH RESERVE, TURN WITH D1722 TO RESERVE, PROCEED TO KWADUVELA RESERVE ED TO MHONGOZINI SCHOOL PROCEED TO KWADUVELA LOADING PROCEED TO P487, TURN YHEID, AND TURN LEFT TO JOIN R33 TURN RIGHT PROCEED TO JOIN N11 PROCEED TO OCEED TO M2 PROCEED TO JOIN RISSIK STREET PROCEED TO PARK CITY RANK, LOADING AND TO ULUNDI USING THE SAME ROUTE.
12.26	FROM ULUNDI F		IN PRINCESS MAGOGO STREET AND TURN LEFT TO JOIN KING DINUZULU AND TURN LEFT TO I PROCEED TO DUMANENI RESERVE LOADING AND OFFLOADING AND BACK THROUGH THE SAME
12.27	FROM ULUNDI T ULUNDI 19 AND	TURN RIGHT TO JOIN R34 PROCEED	ANCE) ICESS MAGOGO AND TURN LEFT TO JOIN KING DINIZULU HIGHWAY JOIN R66, PROCEED TO AND TURN LEFT TO JOIN R33, TURN LEFT AND PROCEED WITH R33 TO DUNDEE AND TURN RIGHT K TO ULUNDI USING THE SAME ROUTE.
12.28	FROM ULUNDI F JOIN R34 PROCI LEFT TO JOIN P	EED AND TURN LEFT TO JOIN R 33 A 483 TURN LEFT TO JOIN N11 TURN R	DISTANCE) IN PRINCESS MAGOGO TURN LEFT TO JOIN KING DINUZULU HIGHWAY JOIN R66 TURN RIGHT TO ND TURN LEFT PROCEED AND TURN RIGHT AT BLOOD RIVER INTERSECTION, PROCEED TURN IGHT TO JOIN ALLEN STREET JOIN MURCHISON STREET AND TURN TO NEWCASTLE TAXI RANK 6, PICK UP PASSENGERS AND RETURN TO ULUNDI USING THE SAME ROUTE.
12.29	FROM ULUNDI T 19 TURN RIGHT	TO JOIN R34, PROCEED TO R33, PRO	ISTANCE) INCESS MAGOGO STREET, TURN LEFT TO JOIN KING DINUZULU HIGHWAY, PROCEED TO ULUNDI OCEED TO DUNDEE PROCEED TO R602, PROCEED TO N11 BECOMING NEWCASTLE ROAD, REET OFF LOADING AND LOADING AND BACK TO ULUNDI USING THE SAME ROUTE.

		transport		GAZETTE
Q		Department:		LGKZNG28-2021-NOV
Ę	All and a series	Transport Province of KwaZulu-Natal		REGION: ALL
1)	Application Nur	nber: APP0046561	2)	Gazette Number: LGKZNG28-2021-NOV
3)	Applicant: BI KH ID NO. 65091153 Association: MA		4)	Applicant Address: P.O. BOX 855 ULUNDI
5)	Existing Licence ID NO. NOT APP	B Holder: NOT APPLICABLE	6)	3838 Existing Licence Holder Address: NOT APPLICABLE
7)	Type of applicat	ion: ADD AUTHORISATIONS/ROUTES	8)	Operating Licence Number: LGKZN0803000971
9)	Vehicle Type: N	OT AVAILABLE	10)	1 X 14 (SEATED) + 0 (STANDING)
11)	Region: ZULULA	ND		
12.1	FROM ULUNDI F GUMEDE STREE LOADING AND C	T WHICH BECOMES UMKHULUTSHANE STREET AND TU	JRN TO JOIN ESERVOIR T	S KING DINIZULU GO STRAIGHT AND TURN LEFT WITH INKOSI I P734 ROAD TO NDLOVANE HIGH SCHOOL ROAD.GO STRAIGHT, TANKS TOWARDS MHLAHLANE RESERVE LOADING AND ING THE SAME ROUTE.
12.2	FROM ULUNDI F	G THE ROAD STRAIGHT AND PASS MAQHINGA HIGH SCI	HOOL TURN	S KING DINIZULU STRAIGHT TO MKHAZANE LOADING AND OFF- RIGHT TOWARDS GODLUMKHONTO PRIMARY SCHOOL AND TURN TURN BACK TO ULUNDI PLAZA TAXI RANK USING THE SAME
12.3	FROM ULUNDI F	28 - ULUNDI TO UNIT A (LOCAL) LAZA TAXI RANK TURN RIGHT TO JOIN PRINCESS MAG AD TURN LEFT TO JOIN MFOLOZI STREET AND TURN BA	OGO AND TL ACK TO ULUN	JRN LEFT TO JOIN KING DINIZULU STREET, TURN LEFT TO JOIN NDI PLAZA TAXI RANK USING THE SAME ROUTE.
12.4	FROM ULUNDI F PASS UNIT C LC SECTION D AND	ADING AND OFF LOADING ALONG THE ROAD PASS, PR TURN LEFT TO JOIN DR. DENNIS MADIDE STREET PRO N RIGHT TO JON F.T MDLALOSE STREET LOADING AND	INCE DABUL	ET AND TURN LEFT JOIN KING ZWELITHINI STREET PROCEED AND AMANZI SCHOOL TURN RIGHT TO JOIN KING SHAKA STREET TO D ENTHONJANENI STREET LOADING AND OFF LOADING ALONG IG ALONG THE ROAD. TURN BACK TO ULUNDI PLAZA TAXI RANK
12.5	FROM ULUNDI F	26 - ULUNDI TO MASHONA (LOCAL) LAZA TAXI RANK TURN RIGHT TO JOIN PRINCESS MAGG 3 THE ROAD, PASS MAHLABATHINI PRIMARY SCHOOL T F. FRANCIS HOSPITAL AND TURN BACK TO ULUNDI PLA:	URN RIGHT	JRN RIGHT TO JOIN KING DINIZULU ROAD LOADING AND OFF TO JOIN P702 LOADING AND OFF LOADING ALONG THE ROAD K USING THE SAME ROUTE.
12.6	FROM ULUNDI F JOIN P244\MAYI PROCEED TO K	WANE-MASHONA JUNCTION TURN RIGHT WITH D1721 T WAPHINDANGENE RESERVE LOADING AND OFF LOADIN 3 THE ROAD, PROCEED WITH D1717 TO VEZUNYAWO A	O NKONJEN	ET AND TURN RIGHT TO JOIN KING DINIZULU AND TURN LEFT TO I HOSPITAL LOADING AND OFF LOADING ALONG THE ROAD HE ROAD, PROCEED TO KWANGILAZI STORE LOADING AND OFF 7A AND TURN RIGHT WITH P244 BACK TO ULUNDI PLAZA TAXI
12.7	FROM ULUNDI F LEFT WITH P244	PROCEED TO MHLAHLANE RESERVE LOADING AND OF	FF LOADING	T AND TURN RIGHT TO JOIN KING DINIZULU STREET AND TURN ALONG THE ROAD,PASS THWASANE HIGH SCHOOL PROCEED TO BACK TO ULUNDI PLAZA TAXI RANK USING THE SAME ROUTES.
12.8	FROM ULUNDI F RIGHT TO JOIN ROAD AND PRO ALONG THE RO LOMO RESERVE PROCEED WITH	2702 PROCEED AND PASS MASHONA, PASS ST FRANSI: CEED TO XOLO LOADING AND OFF LOADING ALONG TH AD AND TURN LEFT TO XASANA RESERVE LOADING ANI ALOADING AND OFF LOADING ALONG THE ROAD ,PROC	S, PASS KW/ HE ROAD PF D OFF LOAD EED TO ISIF DING ALONG	T AND TURN RIGHT TO JOIN KING DINIZULU HIGHWAY AND TURN AVUTHELA RESERVE, LOADING AND OFF LOADING ALONG THE ROCEED TO ISPHIVA RESERVELOMO LOADING AND OFF LOADING ING ALONG THE ROAD AND TURN BACK TO P702 PROCEED TO HIVA RESERVE LOADING AND OFF LOADING ALONG THE ROAD THE ROAD AND PASS MTHUNZIWOXOLO SCHOOL PROCEED JNDI PLAZA TAXI RANK USING THE SAME ROUTE.
12.9	FROM ULUNDI F RIGHT TO JOIN RESERVE LOAD	P702 AND PROCEED TO NTANDAKUWELA RESERVE LOA	ADING AND (O SANGOYA	T AND TURN RIGHT TO JOIN KING DINIZULU HIGHWAY, TURN OFF LOADING ALONG THE ROAD, PROCEED TO MANEKWANE INE RESERVE LOADING AND OFF LOADING AND OFF LOADING IE ROUTE.
12.10	FROM ULUNDI-F WITH P702 AND			ET AND TURN RIGHT TO JOIN KING DINIZULU AND TURN RIGHT NG THE ROAD, PASS WELA PRIMARY SCHOOL AND TURN BACK
12.11	FROM ULUNDI -	20 - ULUNDI TO ZONDELA (LOCAL) PLAZA TAXI RANK TURN LEFT TO JOIN PRINCESS MAG IDE STREET, PASS KING MAGEBA PUBLIC SCHOOL AND	OGO AND TU D BACK TO U	URN LEFT TO JOIN KING ZWELITHINI ROAD, AND TURN RIGHT TO JLUNDIPLAZA TAXI RANK WITH SAME ROUTE.
12.12	KZPRERC2797569 - ULUNDI TO THOKOZA (LOCAL) FROM ULUNDI – PLAZA TAXI RANK TURN RIGHT TO JOIN PRINCESS MAGOGO STREET, AND TURN LEFT TO JOIN KING DINIZULU, TURN LEFT TO JOIN KING CETSHWAYO HIGHWAYP700 TURN RIGHT TOWARDS THENGISANGAYE PRIMARY SCHOOL AND PASS THOKOZA STORE LOADING AND OFF LOADING ALONG THE ROAD PROCEED TO THOKOZA RESERVE AND RETURN BACK WITH SAME ROUTE TO ULUNDI-PLAZA TAXI RANK.			
12.13	FROM ULUNDI-F			T AND TURN LEFT TO JOIN KING DINIZULU AND TURN LEFT TO 3ACK TO JOIN P700 TOWARDS EZIHLABENI RESERVE AND BACK TO

		transport Department: Transport Province of KwaZulu-Natal	GAZETTE LGKZNG28-2021-NOV REGION: ALL
12.14	FROM ULUNDI - NQUNQE PRIMA THE ROAD AND TURN BACK TO DINDI RESERVE LOADING ALON LOADING AND C LOADING ALON	ARY SCHOOL, PASS MLABA TRIBAL AUTHORIT TURN BACK TO P700 TURN LEFT TO KWATHL P700, TURN LEFT TO NTABANKULU RESERVE E WITH P700 LOADING AND OFF LOADING ALO G THE ROAD AND TURN BACK TO P700 PROC JOFF LOADING ALONG THE ROAD AND TURN B	ICESS MAGOGO AND TURN LEFT TO JOIN KING CETSHWAYO HIGHWAY \P700 PASS Y SCHOOL, TURN LEFT TO NTILINGWE RESERVE LOADING AND OFF LOADING ALONG JTHU, PROCEED TO NKONJANE LOADING AND OFF LOADING ALONG THE ROAD, AND LOADING AND OFF LOADING ALONG THE ROAD. TURN BACK TO P700 PROCEED TO NG THE ROAD, TURN RIGHT WITH D1702 TO NJOMELWANE RESERVE LOADING AND OFF EED AND PASS NHLUNGWANE HIGH SCHOOL TURN LEFT TO ZILULWANE RESERVE ACK TO P700 TURN RIGHT WITH D1733 TO NQULWANE RESERVE LOADING AND OFF ND TURN LEFT WITH HLUSHWANA PRIMARY SCHOOL TO BHEKIMBAZO RESERVE AND E.
12.15	FROM ULUNDI F		CESS MAGOGO STREET, AND TURN LEFT TO JOIN KING DINIZULU HIGHWAY AND TURN LOADING AND OFF LOADING ALONG THE ROAD PROCEED TO OKHUKHO MINE AND TURN E.
12.16	FROM ULUNDI F	RESERVE LOADING AND OFF LOADING ALONG	CESS MAGOGO STREET AND TURN LEFT TO KING CETSHWAYO\P700 AND TURN RIGHT 3 THE ROAD PASS TSHENILOLWAZI SCHOOL PROCEED TO DUMANENI AND PASS AND TURN BACK TO ULUNDI-PLAZA TAXI RANK USING THE SAME ROUTE.
12.17	FROM ULUNDI-F	YO AND TURN LEFT WITH D1700 PROCEED TO	MAGOGO STREET AND TURN LEFT TO KING DINIZULU HIGHWAY AND TURN LEFT TO O HLOPHEKHULU TURN RIGHT TO D1715 PASS KWAGIJIMA STORE AND TURN BACK AND O ULUNDI-PLAZA TAXI RANK USING THE SAME ROUTE.
12.18	FROM ULUNDI F HIGHWAY PROC LOADING AND C P52/R66 AND TU TO EZIMFABENI ROAD, PROCEE LOADING ALON THULASIZWE RI HOSPITAL AND	CEED TO JOIN P522, PROCEED TO MADAKA RE DFF LOADING ALONG THE ROAD, PROCEED TI JRN LEFT WITH P487 TO KWACEZA PROCEE I RESERVE LOADING AND OFF LOADING ALON D TO DAMBA RESERVE LOADING AND OFF LO G THE ROAD, PROCEED TO KWA BRUSH RESE ESERVE LOADING AND OFF LOADING ALONG	TO JOIN PRINCESS MAGOGO STREET AND TURN RIGHT TO JOIN KING DINUZULU SERVE LOADING AND OFF LOADING ALONG THE ROAD, PROCEED TO NDINDE RESERVE O MAME RESERVE, LOADING AND OFF LOADING ALONG THE ROAD PROCEED WITH D TO PHANGODE RESERVE LOADING AND OFF LOADIND ALONG THE ROAD, PROCEED IG THE ROAD,PROCEED TO DLABANE RESERVE LOADING AND OFF LOADING AND OFF JADING ALONG THE ROAD, PROCEED TO NHLONGA RESERVE LOADING AND OFF VEVE LOADING AND OFF LOADING ALONG THE ROAD, TWO THE ROAD, PROCEED TO KWADUVELA RESERVE, AND TURN UITH D1722 TO THE ROAD, PROCEED TO KWADUVELA RESERVE, AND TURN LEFT TO THULASIZWE TO MPHONGOZINI SCHOOL LOADING AND OFF LOADING ALONG THE ROAD AND BACK TO
12.19	FROM ULUNDI-T LEFT TO JOIN P KWAMAHLEZA F TO JOIN P704,F OGODWENI RES TURN BACK WIT	244 AND PROCEED PASS NKONJENI AREA, A RESERVE AND TURN RIGHT TO JOIN 2292,PRC PROCEED AND PASS IDLEBE STORE AND TUR SERVE PROCEED TO D1718 AND TURN RIGH	ESS MAGOGO STREET AND TURN RIGHT TO JOIN KING DINIZULU HIGHWAY AND TURN ND PROCEED TO MHLAHLANE RESERVE AND TURN RIGHT TO JOIN P704 PROCEED TO OCEED TO GOQO RESERVE, PROCEED TO KWANGENETSHENI RESERVE AND TURN BACK N RIGHT TO D1718, PASS IDLEBE SCHOOL AND TURN RIGHT WITH 2293 PROCEED TO T WITH P704 PASS MWELASE PRIMARY SCHOOL PROCEED TO MLOVU RESERVE AND TETEMU RESERVE LOADING AND OFF LOADING ALONG THE ROAD AND TURN BACK TO
12.20	FROM ULUNDI F TO P522 PASS N ROAD PROCEE LOADING AND O	NDINDE RESERVE PROCEED PASS KWAMAME D PASS SONKESHANA PRIMARY SCHOOL LO/ DFF LOADING ALONG THE ROAD PROCEED AN	CESS MAGOGO STREET AND TURN RIGHT TO JOIN KING DINIZULU HIGHWAY PROCEED I TURN LEFT WITH D1820 TO OSUTU RESERVE LOADING AND OFF LOADING ALONG THE ADING AND OFF LOADING ALONG THE ROAD ,PROCEED AND PASS OSUTHU SCHOOL ND PASS QUEEN KAMSWELI SCHOOL LOADING AND OFF LOADING ALONG THE ROAD DADING ALONG THE ROAD AND TURN BACK TO ULUNDI PLAZA TAXI RANK USING THE
12.21	FROM ULUNDI F TURN RIGHT TO LANDULWAZI PI) JOIN R34 LOADING AND OFF LOADING ALON RIMARY SCHOOL AND PROCEED TO ESIGODI RIMARY SCHOOL LOADING AND OFF LOADING	PRINCESS MAGOGO STREET AND TURN LEFT TO JOIN KING DINIZULU HIGHWAY AND G THE ROAD PROCEED AND PASS MAKHOSINI RESERVE AND TURN RIGHT TO PHOLA RESERVE LOADING AND OFF LOADING ALONG THE ROAD, PROCEED AND PASS & ALONG THE ROAD AND TURN BACK TO ULUNDI PLAZA TAXI RANK USING THE SAME
12.22	FROM ULUNDI F PROCEED TO U PROCEED AND STORE LOADING LOADING ALON PENTECOSTAL TURN LEFT WIT	LUNDI 19 WITH P52 AND TURN RIGHT TO JOIN CROSS MAPHOMA BRIDGE PASS MPOFAZAN G AND OFF LOADING ALONG THE ROAD PROC G THE ROAD AND TURN LEFT PASS MPUNGAI CHURCH LOADING AND OFF LOADING ALONG H D 3144 PROCEED TO EZIBOMVU RESERVE	PRINCESS MAGOGO STREET AND TURN LEFT TO JOIN KING DINIZULU HIGHWAY I R34, PROCEED TO EMAKHOSINI RESERVE LOADING AND OFF LOADING ALONG THE A CRÈCHE PROCEED TO P47 AND TURN RIGHT TO DENNY DALTON PASS MDUMEZWENI ZEED AND TURN RIGHT WITH PASS BUHLEBELANGA SCHOOL LOADING AND OFF WHLOPHE POLICE STATION LOADING AND OFF LOADING ALONG THE ROAD PASS I THE ROAD PROCEED WITH D 3142 LOADING AND OFF LOADING ALONG THE ROAD AND AND TURN BACK TO ULUNDI-PLAZA TAXI RANK USING THE SAME ROUTE.
12.23	FROM ULUNDI – PROCEED TO U OFF LOADING A PROCEED TO P	ILUNDI 19 WITH R 66 TO JOIN R34 PASS EMAK ALONG THE ROAD PROCEED WITH P432 TO BA 250,LOADING AND OFF LOADING ALONG THE	CE) I PRINCESS MAGOGO STREET AND TURN LEFT TO JOIN KING DINIZULU HIGHWAY, AND HOSINI RESERVE AND TURN LEFT TO BABANANGO RESERVE WITH P432 LOADING AND BANAGO PASS KONINGSDAL FARM PROCEED AND CROSS MPEMBENI BRIDGE ROAD TURN RIGHT TO JOIN P48 PROCEED TO BABANANGO LOADING AND OFF LOADING BABANANGO TAXI RANK AND TURN BACK TO ULUNDI –PLAZA TAXI RANK USING THE
12.24	FROM ULUNDI-F TO JOIN P522,P LOADING ALON- LEFT TO KWA-C LOADING AND C DAMBA RESER\ PROCEED TO K LOADING ALON-	ROCEED TO MADAKA RESERVE LOADING ANI G THE ROAD, PROCEED TO MAME RESERVE, JEZA PROCEED TO PHANGODE RESERVE LOA DFF LOADING ALONG THE ROAD, PROCEED TI VE LOADING AND OFF LOADING AND OFF LOA WA-BRUSH RESERVE LOADING AND OFF LOA	SESS MAGGGO STREET AND TURN RIGHT TO JOIN KING DINIZULU HIGHWAY PROCEED O OFF LOADING ALONG THE ROAD, PROCEED TO NDINDE RESERVE LOADING AND OFF LOADING AND OFF LOADING ALONG THE ROAD PROCEED WITH P5221 R66 AND TURN DING AND OFF LOADING ALONG THE ROAD, PROCEED TO EZIMFABENI RESERVE, O LDABANE RESERVE LOADING ALONG THE ROAD, PROCEED TO COAD, PROCEED TO NHLONGA RESERVE LOADING AND OFF LOADING ALONG THE ROAD, DING ALONG THE ROAD, TURN WITH D172 TO THULASIZWE RESERVE LOADING AND OFF REVCE PROCEED TO P487 TURN WITH D172 TO THULASIZWE RESERVE LOADING AND OFF LOADING THE ROAD, TURN WITH D172 TO THULASIZWE RESERVE LOADING AND OFF LOADING ALONG THE ROAD, PROCEED TO DING ALONG THE ROAD, TURN WITH D172 TO THULASIZWE RESERVE LOADING AND OFF LOADING AND OFF LOADING AND OFF LOADING AND OFF LOADING AND OFF LOADING AND OFF LOADING AND OFF LOADING AND OFF LOADING AND OFF LOADING ALONG THE ROAD, DING ALONG THE ROAD, TURN WITH D172 TO THULASIZWE RESERVE LOADING AND OFF LOADING AND OFF LOADING ALONG THE ROAD, TURN WITH D172 TO THULASIZWE RESERVE LOADING AND OFF LOADING AND



1		transport		GAZETTE			
2		Department:					
K		Transport Province of KwaZulu-Natal		REGION: ALL			
1)	Application Nur	nber: APP0046564	2)	Gazette Number: LGKZNG28-2021-NOV			
3)	Applicant: BI KI ID NO. 6509115 Association: M/		4)	Applicant Address: P.O. BOX 855 ULUNDI			
5)	Existing Licenc ID NO. NOT APP	e Holder: NOT APPLICABLE PLICABLE	6)	3838 Existing Licence Holder Address: NOT APPLICABLE			
7)	Type of applica	ion: ADD AUTHORISATIONS/ROUTES	8)	Operating Licence Number: LGKZN0803001243			
9) 11)	Vehicle Type: N Region: ZULUL		10)	1 X 15 (SEATED) + 0 (STANDING)			
12.1	FROM ULUNDI F GUMEDE STREE LOADING AND C	T WHICH BECOMES UMKHULUTSHANE STREET ANI	D TURN TO JOIN IE RESERVOIR T	KING DINIZULU GO STRAIGHT AND TURN LEFT WITH INKOSI P734 ROAD TO NDLOVANE HIGH SCHOOL ROAD.GO STRAIGHT, ANKS TOWARDS MHLAHLANE RESERVE LOADING AND NG THE SAME ROUTE.			
12.2	FROM ULUNDI F	KZPRERC2797079 - ULUNDI TO MKHAZANA (LOCAL) FROM ULUNDI PLAZA TAXI RANK TURN RIGHT TO JOIN PRINCESS MAGOGO CROSS KING DINIZULU STRAIGHT TO MKHAZANE LOADING AND OFF- LOADING ALONG THE ROAD STRAIGHT AND PASS MAQHINGA HIGH SCHOOL TURN RIGHT TOWARDS GODLUMKHONTO PRIMARY SCHOOL AND TURN BACK TOWARDS WHITE UMFOLOZI BRIDGE TOWARDS KWAMJIBHA RESERVE AND TURN BACK TO ULUNDI PLAZA TAXI RANK USING THE SAME					
12.3	FROM ULUNDI F	28 - ULUNDI TO UNIT A (LOCAL) ILAZA TAXI RANK TURN RIGHT TO JOIN PRINCESS M AD TURN LEFT TO JOIN MFOLOZI STREET AND TUR!	IAGOGO AND TU N BACK TO ULUN	IRN LEFT TO JOIN KING DINIZULU STREET, TURN LEFT TO JOIN IDI PLAZA TAXI RANK USING THE SAME ROUTE.			
12.4	FROM ULUNDI F PASS UNIT C LO SECTION D AND	ADING AND OFF LOADING ALONG THE ROAD PASS, TURN LEFT TO JOIN DR. DENNIS MADIDE STREET F N RIGHT TO JON F.T MDLALOSE STREET LOADING A	PRINCE DABUL	T AND TURN LEFT JOIN KING ZWELITHINI STREET PROCEED AND AMANZI SCHOOL TURN RIGHT TO JOIN KING SHAKA STREET TO EMTHONJANENI STREET LOADING AND OFF LOADING ALONG G ALONG THE ROAD. TURN BACK TO ULUNDI PLAZA TAXI RANK			
12.5	FROM ULUNDI F		OL TURN RIGHT	IRN RIGHT TO JOIN KING DINIZULU ROAD LOADING AND OFF TO JOIN P702 LOADING AND OFF LOADING ALONG THE ROAD & USING THE SAME ROUTE.			
12.6	FROM ULUNDI F JOIN P244\MAYI PROCEED TO K LOADING ALON	WANE-MASHONA JUNCTION TURN RIGHT WITH D172 WAPHINDANGENE RESERVE LOADING AND OFF LOA	21 TO NKONJENI ADING ALONG TH	ET AND TURN RIGHT TO JOIN KING DINIZULU AND TURN LEFT TO HOSPITAL LOADING AND OFF LOADING ALONG THE ROAD HE ROAD, PROCEED TO KWANGILAZI STORE LOADING AND OFF A AND TURN RIGHT WITH P244 BACK TO ULUNDI PLAZA TAXI			
12.7	FROM ULUNDI F	PROCEED TO MHLAHLANE RESERVE LOADING ANI	D OFF LOADING	T AND TURN RIGHT TO JOIN KING DINIZULU STREET AND TURN ALONG THE ROAD, PASS THWASANE HIGH SCHOOL PROCEED TO BACK TO ULUNDI PLAZA TAXI RANK USING THE SAME ROUTES.			
12.8	FROM ULUNDI F RIGHT TO JOIN ROAD AND PRO ALONG THE RO LOMO RESERVI PROCEED WITH	P702 PROCEED AND PASS MASHONA, PASS ST FRA CEED TO XOLO LOADING AND OFF LOADING ALON AD AND TURN LEFT TO XASANA RESERVE LOADING E LOADING AND OFF LOADING ALONG THE ROAD ,PF	NSIS, PASS KWA G THE ROAD PR AND OFF LOAD ROCEED TO ISIP OADING ALONG	T AND TURN RIGHT TO JOIN KING DINIZULU HIGHWAY AND TURN VUTHELA RESERVE, LOADING AND OFF LOADING ALONG THE COCEED TO ISPHIVA RESERVELOMO LOADING AND OFF LOADING ING ALONG THE ROAD AND TURN BACK TO P702 PROCEED TO HIVA RESERVE LOADING AND OFF LOADING ALONG THE ROAD THE ROAD AND PASS MTHUNZIWOXOLO SCHOOL PROCEED INDI PLAZA TAXI RANK USING THE SAME ROUTE.			
12.9	FROM ULUNDI F RIGHT TO JOIN RESERVE LOAD	P702 AND PROCEED TO NTANDAKUWELA RESERVE	LOADING AND C	F AND TURN RIGHT TO JOIN KING DINIZULU HIGHWAY, TURN SFF LOADING ALONG THE ROAD, PROCEED TO MANEKWANE NE RESERVE LOADING AND OFF LOADING AND OFF LOADING E ROUTE.			
12.10	FROM ULUNDI-F WITH P702 AND			ET AND TURN RIGHT TO JOIN KING DINIZULU AND TURN RIGHT IG THE ROAD, PASS WELA PRIMARY SCHOOL AND TURN BACK			
12.11	FROM ULUNDI -	20 - ULUNDI TO ZONDELA (LOCAL) PLAZA TAXI RANK TURN LEFT TO JOIN PRINCESS N NDE STREET, PASS KING MAGEBA PUBLIC SCHOOL		JRN LEFT TO JOIN KING ZWELITHINI ROAD, AND TURN RIGHT TO LUNDI –PLAZA TAXI RANK WITH SAME ROUTE.			
12.12	FROM ULUNDI - KING CETSHWA	39 - ULUNDI TO THOKOZA (LOCAL) PLAZA TAXI RANK TURN RIGHT TO JOIN PRINCESS YO HIGHWAYP700 TURN RIGHT TOWARDS THENGI 3 THE ROAD PROCEED TO THOKOZA RESERVE AND	SANGAYE PRIMA	ET, AND TURN LEFT TO JOIN KING DINIZULU, TURN LEFT TO JOIN RY SCHOOL AND PASS THOKOZA STORE LOADING AND OFF WITH SAME ROUTE TO ULUNDI-PLAZA TAXI RANK.			
12.13	FROM ULUNDI-F			T AND TURN LEFT TO JOIN KING DINIZULU AND TURN LEFT TO AACK TO JOIN P700 TOWARDS EZIHLABENI RESERVE AND BACK TO			

		transport	C A 7ETTE
24		transport Department:	GAZETTE
1		Transport	LGKZNG28-2021-NOV
	State of State	Province of KwaZulu-Natal	REGION: ALL
12.14	FROM ULUNDI - NQUNQE PRIMA THE ROAD AND TURN BACK TO DINDI RESERVE LOADING ALONG LOADING ALONG	RY SCHOOL, PASS MLABA TRIBAL AUTH TURN BACK TO P700 TURN LEFT TO KW, 7700, TURN LEFT TO NTABANKULU RESE WITH P700 LOADING AND OFF LOADING S THE ROAD AND TURN BACK TO P700 FF LOADING ALONG THE ROAD AND TUI	PRINCESS MAGOGO AND TURN LEFT TO JOIN KING CETSHWAYO HIGHWAY \P700 PASS ORITY SCHOOL, TURN LEFT TO NTILINGWE RESERVE LOADING AND OFF LOADING ALONG ATHUTHU, PROCEED TO NKONJANE LOADING AND OFF LOADING ALONG THE ROAD. AND RVE LOADING AND OFF LOADING ALONG THE ROAD. TURN BACK TO P700 PROCEED TO ALONG THE ROAD, TURN RIGHT WITH D1702 TO NJOMELWANE RESERVE LOADING AND OFF ROCEED AND PASS NHLUNGWANE HIGH SCHOOL TURN LEFT TO ZILULWANE RESERVE RN BACK TO P700 TURN RIGHT WITH D1733 TO NQULWANE RESERVE LOADING AND OFF ED AND TURN LEFT WITH HLUSHWANA PRIMARY SCHOOL TO BHEKIMBAZO RESERVE AND OUTE.
12.15	FROM ULUNDI P LEFT TO KING C		PRINCESS MAGOGO STREET, AND TURN LEFT TO JOIN KING DINIZULU HIGHWAY AND TURN RVE LOADING AND OFF LOADING ALONG THE ROAD PROCEED TO OKHUKHO MINE AND TURN OUTE.
12.16	FROM ULUNDI P TO DUMANENI F	ESERVE LOADING AND OFF LOADING A	RINCESS MAGOGO STREET AND TURN LEFT TO KING CETSHWAYO\P700 AND TURN RIGHT LONG THE ROAD PASS TSHENILOLWAZI SCHOOL PROCEED TO DUMANENI AND PASS OOL AND TURN BACK TO ULUNDI-PLAZA TAXI RANK USING THE SAME ROUTE.
12.17	FROM ULUNDI-P KING CETSHWA	YO AND TURN LEFT WITH D1700 PROCE	ESS MAGOGO STREET AND TURN LEFT TO KING DINIZULU HIGHWAY AND TURN LEFT TO ED TO HLOPHEKHULU TURN RIGHT TO D1715 PASS KWAGIJIMA STORE AND TURN BACK AND CK TO ULUNDI-PLAZA TAXI RANK USING THE SAME ROUTE.
12.18	FROM ULUNDI P HIGHWAY PROC LOADING AND C P52/R66 AND TU TO EZIMFABENI ROAD, PROCEEI LOADING ALONG THULASIZWE RE HOSPITAL AND	EED TO JOIN P522, PROCEED TO MADAK FF LOADING ALONG THE ROAD, PROCE RN LEFT WITH P487 TO KWACEZA PRO RESERVE LOADING AND OFF LOADING / D TO DAMBA RESERVE LOADING AND OF S THE ROAD, PROCEED TO KWA BRUSH I SERVE LOADING AND OFF LOADING AL	IGHT TO JOIN PRINCESS MAGOGO STREET AND TURN RIGHT TO JOIN KING DINUZULU IA RESERVE LOADING AND OFF LOADING ALONG THE ROAD, PROCEED TO NDINDE RESERVE ED TO MAME RESERVE, LOADING AND OFF LOADING ALONG THE ROAD PROCEED WITH DCEED TO PHANGODE RESERVE LOADING AND OFF LOADING ALONG THE ROAD, PROCEED ALONG THE ROAD, PROCEED TO DLABANE RESERVE LOADING AND OFF LOADING ALONG THE FELOADING ALONG THE ROAD, PROCEED TO NHLONGA RESERVE LOADING AND OFF RESERVE LOADING ALONG THE ROAD, PROCEED TO NHLONGA RESERVE LOADING AND OFF RESERVE LOADING AND OFF LOADING ALONG THE ROAD, PROCEED ONG THE ROAD, PROCEED TO WHLONGA RESERVE LOADING AND OFF RESERVE LOADING AND OFF LOADING ALONG THE ROAD, TURN WITH D1722 TO ONG THE ROAD, PROCEED TO KWADUVELA RESERVE, AND TURN LEFT TO THULASIZWE EED TO MPHONGOZINI SCHOOL LOADING AND OFF LOADING ALONG THE ROAD AND BACK TO
12.19	FROM ULUNDI-T LEFT TO JOIN P2 KWAMAHLEZA R TO JOIN P704,P OGODWENI RES TURN BACK WIT	244 AND PROCEED PASS NKONJENI AR IESERVE AND TURN RIGHT TO JOIN 2292 ROCEED AND PASS IDLEBE STORE AND ERVE PROCEED TO D1718 AND TURN F	AL) INCESS MAGOGO STREET AND TURN RIGHT TO JOIN KING DINIZULU HIGHWAY AND TURN 54, AND PROCEED TO MHLAHLANE RESERVE AND TURN RIGHT TO JOIN P704 PROCEED TO .PROCEED TO GOQO RESERVE, PROCEED TO KWANGENETSHENI RESERVE AND TURN BACK TURN RIGHT TO D1718, PASS IDLEB SCHOOL AND TURN RIGHT WITH 2293 PROCEED TO RIGHT WITH P704 PASS MWELASE PRIMARY SCHOOL PROCEED TO MLOVU RESERVE AND D ISITETEMU RESERVE LOADING AND OFF LOADING ALONG THE ROAD AND TURN BACK TO
12.20	FROM ULUNDI P TO P522 PASS N ROAD PROCEE LOADING AND C	DINDE RESERVE PROCEED PASS KWAM D PASS SONKESHANA PRIMARY SCHOO FF LOADING ALONG THE ROAD PROCEE	PRINCESS MAGOGO STREET AND TURN RIGHT TO JOIN KING DINIZULU HIGHWAY PROCEED MAME TURN LEFT WITH D1820 TO OSUTU RESERVE LOADING AND OFF LOADING ALONG THE L LOADING AND OFF LOADING ALONG THE ROAD ,PROCEED AND PASS OSUTHU SCHOOL ED AND PASS QUEEN KAMSWELI SCHOOL LOADING AND OFF LOADING ALONG THE ROAD FF LOADING ALONG THE ROAD AND TURN BACK TO ULUNDI PLAZA TAXI RANK USING THE
12.21	FROM ULUNDI P TURN RIGHT TO LANDULWAZI PF	JOIN R34 LOADING AND OFF LOADING A RIMARY SCHOOL AND PROCEED TO ESIC RIMARY SCHOOL LOADING AND OFF LOA	DIN PRINCESS MAGOGO STREET AND TURN LEFT TO JOIN KING DINIZULU HIGHWAY AND LONG THE ROAD PROCEED AND PASS MAKHOSINI RESERVE AND TURN RIGHT TO SODIPHOLA RESERVE LOADING AND OFF LOADING ALONG THE ROAD, PROCEED AND PASS DING ALONG THE ROAD AND TURN BACK TO ULUNDI PLAZA TAXI RANK USING THE SAME
12.22	FROM ULUNDI P PROCEED TO UI PROCEED AND (STORE LOADING LOADING ALONG PENTECOSTAL (LUNDI 19 WITH P52 AND TURN RIGHT TO CROSS MAPHOMA BRIDGE PASS MPOFA & AND OFF LOADING ALONG THE ROAD I & THE ROAD AND TURN LEFT PASS MPU CHURCH LOADING AND OFF LOADING AI	OIN PRINCESS MAGOGO STREET AND TURN LEFT TO JOIN KING DINIZULU HIGHWAY JOIN R34, PROCEED TO EMAKHOSINI RESERVE LOADING AND OFF LOADING ALONG THE ZANA CRÈCHE PROCEED TO P47 AND TURN RIGHT TO DENNY DALTON PASS MDUMEZWENI PROCEED AND TURN RIGHT WITH PASS BUHLEBELANGA SCHOOL LOADING AND OFF NGAMHLOPHE POLICE STATION LOADING AND OFF LOADING ALONG THE ROAD PASS ONG THE ROAD PROCEED WITH D 3142 LOADING AND OFF LOADING ALONG THE ROAD AND RVE AND TURN BACK TO ULUNDI-PLAZA TAXI RANK USING THE SAME ROUTE.
12.23	FROM ULUNDI – PROCEED TO UL OFF LOADING A PROCEED TO P2 ALONG THE RO/ SAME ROUTE.	LUNDI 19 WITH R 66 TO JOIN R34 PASS E LONG THE ROAD PROCEED WITH P432 T 50,LOADING AND OFF LOADING ALONG ND,PASS BABANANGO VILLAGE PROCEE	JOIN PRINCESS MAGOGO STREET AND TURN LEFT TO JOIN KING DINIZULU HIGHWAY, AND MAKHOSINI RESERVE AND TURN LEFT TO BABANANGO RESERVE WITH P432 LOADING AND O BABANAGO PASS KONINGSDAL FARM PROCEED AND CROSS MPEMBENI BRIDGE THE ROAD TURN RIGHT TO JOIN P48 PROCEED TO BABANANGO LOADING AND OFF LOADING D TO BABANANGO TAXI RANK AND TURN BACK TO ULUNDI –PLAZA TAXI RANK USING THE
12.24	FROM ULUNDI-F TO JOIN P522,PF LOADING ALON(LEFT TO KWA-C LOADING AND C DAMBA RESERV PROCEED TO KI LOADING ALON(ROCEED TO MADAKA RESERVE LOADING 3 THE ROAD, PROCEED TO MAME RESEI 22A PROCEED TO PHANGODE RESERVE FF LOADING ALONG THE ROAD, PROCE E LOADING AND OFF LOADING ALONG T WA-BRUSH RESERVE LOADING AND OFF	RINCESS MAGOGO STREET AND TURN RIGHT TO JOIN KING DINIZULU HIGHWAY PROCEED 5 AND OFF LOADING ALONG THE ROAD, PROCEED TO NDINDE RESERVE LOADING AND OFF RVE, LOADING AND OFF LOADING ALONG THE ROAD PROCEED WITH P522\ R66 AND TURN LOADING AND OFF LOADING ALONG THE ROAD, PROCEED TO EZIMFABENI RESERVE, ED TO LDABANE RESERVE LOADING AND OFF LOADING ALONG THE ROAD, PROCEED TO HE ROAD, PROCEED TO NHLONGA RESERVE LOADING AND OFF LOADING ALONG THE ROAD, LOADING ALONG THE ROAD, TURN WITH D172 TO TULLASIZWE RESERVE LOADING ALONG FHE ROADING AND OFF RESERVE PROCEED TO P487 TURN RIGHT TO JOIN R34, TURN RIGHT AND PROCEED TO

		transport Department: Transport Province of KwaZulu-Na	LGKZNG28-2021-NOV REGION: ALL
12.25	FROM ULUNDI 1 JOIN P522 PROO PROCEED TO F PROCEED TO T PROCEED TO T RIGHT TO JOIN VOLKRUST PRO	CEED TO MADAKA RESERVE, PROC HANGODE RESERVE, PROCEED TO HULONGA RESERVE, PROCEED TO HULASIZWEICEZA HOSPITAL, PROC R34, AND TURN RIGHT TOWARDS OCEED TO R23, PROCEED TO N3, PI	DHANNESBURG (LONG DISTANCE) RINCESS MAGOGO STREET AND TURN RIGHT TO JOIN KING DINIZULU HIGHWAY AND TURN LEFT TO SEED TO MAME RESERVE, PROCEED WITH P522/R66 AND TURN LEFT TO P487 TO KWACEZA D EZIMFABENI RESERVE, PROCEED TO DLABANE RESERVE PROCEED, TO DAMBA RESERVE (WABRUSH RESERVE, TURN WITH D1722 TO RESERVE, PROCEED TO KWADUVELA SEED TO MHONGOZINI SCHOOL PROCEED TO KWADUVELA LOADING PROCEED TO P487, TURN //RYHEID, AND TURN LEFT TO JOIN R33 TURN RIGHT PROCEED TO JOIN N11 PROCEED TO ROCEED TO M2 PROCEED TO JOIN R3SIK STREET PROCEED TO PARK CITY RANK, LOADING AND K TO ULUNDI USING THE SAME ROUTE.
12.26	FROM ULUNDI F) OIN PRINCESS MAGOGO STREET AND TURN LEFT TO JOIN KING DINUZULU AND TURN LEFT TO JM PROCEED TO DUMANENI RESERVE LOADING AND OFFLOADING AND BACK THROUGH THE SAME
12.27	FROM ULUNDI 1 ULUNDI 19 AND	TURN RIGHT TO JOIN R34 PROCEE	STANCE) NINCESS MAGOGO AND TURN LEFT TO JOIN KING DINIZULU HIGHWAY JOIN R66, PROCEED TO D AND TURN LEFT TO JOIN R33, TURN LEFT AND PROCEED WITH R33 TO DUNDEE AND TURN RIGHT ICK TO ULUNDI USING THE SAME ROUTE.
12.28	FROM ULUNDI F JOIN R34 PROC LEFT TO JOIN P	EED AND TURN LEFT TO JOIN R 33 483 TURN LEFT TO JOIN N11 TURN	B DISTANCE) JOIN PRINCESS MAGOGO TURN LEFT TO JOIN KING DINUZULU HIGHWAY JOIN R66 TURN RIGHT TO AND TURN LEFT PROCEED AND TURN RIGHT AT BLOOD RIVER INTERSECTION, PROCEED TURN RIGHT TO JOIN ALLEN STREET JOIN MURCHISON STREET AND TURN TO NEWCASTLE TAXI RANK RS, PICK UP PASSENGERS AND RETURN TO ULUNDI USING THE SAME ROUTE.
12.29	FROM ULUNDI 1 19 TURN RIGHT	TO JOIN R34, PROCEED TO R33, P	DISTANCE) RINCESS MAGOGO STREET, TURN LEFT TO JOIN KING DINUZULU HIGHWAY, PROCEED TO ULUNDI ROCEED TO DUNDEE PROCEED TO R602, PROCEED TO N11 BECOMING NEWCASTLE ROAD, TREET OFF LOADING AND LOADING AND BACK TO ULUNDI USING THE SAME ROUTE.

		transport		GAZETTE
9		Department:		LGKZNG28-2021-NOV
4		Transport Province of KwaZulu-Natal		REGION: ALL
1)	Application Nun	iber: APP0046566	2)	Gazette Number: LGKZNG28-2021-NOV
3)	Applicant: MM N ID NO. 74081755 Association: MA		4)	Applicant Address: P O BOX 181 MAHLABATHINI 3865
5)	Existing Licence ID NO. NOT APP	Holder: NOT APPLICABLE LICABLE	6)	Existing Licence Holder Address: NOT APPLICABLE
7)	Type of applicat	ion: ADD AUTHORISATIONS/ROUTES	8)	Operating Licence Number: LGKZN0803000501
9)	Vehicle Type: M		10)	1 X 15 (SEATED) + 0 (STANDING)
11) 12.1	Region: ZULULA	ND		
12.1	FROM ULUNDI P GUMEDE STREE LOADING AND C	LAZA TAXI RANK TURN RIGHT TO JÓIN PRINCESS M. T WHICH BECOMES UMKHULUTSHANE STREET AND) TURN TO JOIN E RESERVOIR T	KING DINIZULU GO STRAIGHT AND TURN LEFT WITH INKOSI P734 ROAD TO NDLOVANE HIGH SCHOOL ROAD.GO STRAIGHT, ANKS TOWARDS MHLAHLANE RESERVE LOADING AND NG THE SAME ROUTE.
12.2	FROM ULUNDI P	S THE ROAD STRAIGHT AND PASS MAQHINGA HIGH	SCHOOL TURN	KING DINIZULU STRAIGHT TO MKHAZANE LOADING AND OFF- RIGHT TOWARDS GODLUMKHONTO PRIMARY SCHOOL AND TURN FURN BACK TO ULUNDI PLAZA TAXI RANK USING THE SAME
12.3	FROM ULUNDI P	28 - ULUNDI TO UNIT A (LOCAL) LAZA TAXI RANK TURN RIGHT TO JOIN PRINCESS M AD TURN LEFT TO JOIN MFOLOZI STREET AND TURN	AGOGO AND TL BACK TO ULUN	RN LEFT TO JOIN KING DINIZULU STREET, TURN LEFT TO JOIN IDI PLAZA TAXI RANK USING THE SAME ROUTE.
12.4	KZPRERC279717 FROM ULUNDI P PASS UNIT C LO SECTION D AND	7 - ULUNDI TO UNIT C & D (LOCAL) LAZA TAXI RANK TURN RIGHT TO JOIN PRINCESS M. ADING AND OFF LOADING ALONG THE ROAD PASS, TURN LEFT TO JOIN DR. DENNIS MADIDE STREET P I RIGHT TO JON F.T MDLALOSE STREET LOADING AI	AGOGO STREE PRINCE DABUL ROCEEDING TO	T AND TURN LEFT JOIN KING ZWELITHINI STREET PROCEED AND AMANZI SCHOOL TURN RIGHT TO JOIN KING SHAKA STREET TO EMTHONJANENI STREET LOADING AND OFF LOADING ALONG G ALONG THE ROAD. TURN BACK TO ULUNDI PLAZA TAXI RANK
12.5	KZPRERC279722 FROM ULUNDI P LOADING ALONG	26 - ULUNDI TO MASHONA (LOCAL) LAZA TAXI RANK TURN RIGHT TO JOIN PRINCESS M	L TURN RIGHT	IRN RIGHT TO JOIN KING DINIZULU ROAD LOADING AND OFF TO JOIN P702 LOADING AND OFF LOADING ALONG THE ROAD K USING THE SAME ROUTE.
12.6	FROM ULUNDI P JOIN P244\MAYIV PROCEED TO KV	VANE-MASHONA JUNCTION TURN RIGHT WITH D172 VAPHINDANGENE RESERVE LOADING AND OFF LOA 3 THE ROAD, PROCEED WITH D1717 TO VEZUNYAW	1 TO NKONJEN DING ALONG TI	ET AND TURN RIGHT TO JOIN KING DINIZULU AND TURN LEFT TO HOSPITAL LOADING AND OFF LOADING ALONG THE ROAD HE ROAD, PROCEED TO KWANGILAZI STORE LOADING AND OFF A AND TURN RIGHT WITH P244 BACK TO ULUNDI PLAZA TAXI
12.7	FROM ULUNDI P LEFT WITH P244	PROCEED TO MHLAHLANE RESERVE LOADING AND	OFF LOADING	I AND TURN RIGHT TO JOIN KING DINIZULU STREET AND TURN ALONG THE ROAD,PASS THWASANE HIGH SCHOOL PROCEED TO BACK TO ULUNDI PLAZA TAXI RANK USING THE SAME ROUTES.
12.8	FROM ULUNDI P RIGHT TO JOIN I ROAD AND PRO ALONG THE RO/ LOMO RESERVE PROCEED WITH	2702 PROCEED AND PASS MASHONA, PASS ST FRAM CEED TO XOLO LOADING AND OFF LOADING ALONG ND AND TURN LEFT TO XASANA RESERVE LOADING LOADING AND OFF LOADING ALONG THE ROAD ,PR	NSIS, PASS KWA THE ROAD PF AND OFF LOAD OCEED TO ISIP DADING ALONG	T AND TURN RIGHT TO JOIN KING DINIZULU HIGHWAY AND TURN AVUTHELA RESERVE, LOADING AND OFF LOADING ALONG THE IOCEED TO ISPHIVA RESERVELOMO LOADING AND OFF LOADING ING ALONG THE ROAD AND TURN BACK TO P702 PROCEED TO HIVA RESERVE LOADING AND OFF LOADING ALONG THE ROAD THE ROAD AND PASS MTHUNZIWOXOLO SCHOOL PROCEED INDI PLAZA TAXI RANK USING THE SAME ROUTE.
12.9	KZPRERC279742 FROM ULUNDI P RIGHT TO JOIN I RESERVE LOAD	2 - ULUNDI TO NTANDAKUWELA (LOCAL). LAZA TAXI RANK TURN RIGHT TO JOIN PRINCESS M. 2702 AND PROCEED TO NTANDAKUWELA RESERVE	AGOGO STREE LOADING AND (D TO SANGOYA	T AND TURN RIGHT TO JOIN KING DINIZULU HIGHWAY, TURN FF LOADING ALONG THE ROAD, PROCEED TO MANEKWANE NE RESERVE LOADING AND OFF LOADING AND OFF LOADING
12.10	KZPRERC279747 FROM ULUNDI-P WITH P702 AND	'1 - ULUNDI TO WELA (LOCAL) LAZA TAXI RANK TURN RIGHT TO JOIN PRINCESS M.	AGOOGO STRE	ET AND TURN RIGHT TO JOIN KING DINIZULU AND TURN RIGHT IG THE ROAD, PASS WELA PRIMARY SCHOOL AND TURN BACK
12.11	FROM ULUNDI -	20 - ULUNDI TO ZONDELA (LOCAL) PLAZA TAXI RANK TURN LEFT TO JOIN PRINCESS M IDE STREET, PASS KING MAGEBA PUBLIC SCHOOL A		JRN LEFT TO JOIN KING ZWELITHINI ROAD, AND TURN RIGHT TO LUNDI –PLAZA TAXI RANK WITH SAME ROUTE.
12.12	FROM ULUNDI – KING CETSHWA		ANGAYE PRIMA	ET, AND TURN LEFT TO JOIN KING DINIZULU, TURN LEFT TO JOIN RY SCHOOL AND PASS THOKOZA STORE LOADING AND OFF WITH SAME ROUTE TO ULUNDI-PLAZA TAXI RANK.
12.13	FROM ULUNDI-P JOIN KING CETS	8 - ULUNDI TO EZIHLABENI (LOCAL) LAZA TAXI RANK TURN RIGHT TO JOIN PRINCESS M. HWAYO\P700 PASS ONDINI MUSEUM TURN LEFT TO AXI RANK WITH SAME ROUTE.	AGOGO STREE NDAYINI AND E	T AND TURN LEFT TO JOIN KING DINIZULU AND TURN LEFT TO ACK TO JOIN P700 TOWARDS EZIHLABENI RESERVE AND BACK TO

-

		transport	GAZETTE
25		Department:	
		Transport	REGION: ALL
	SUBILITIES SUBIL	Province of KwaZulu-Natal	REGION. ALL
12.14	FROM ULUNDI - NQUNQE PRIMA THE ROAD AND TURN BACK TO DINDI RESERVE LOADING ALON LOADING AND C LOADING ALON	RY SCHOOL, PASS MLABA TRIBAL AUTHO TURN BACK TO P700 TURN LEFT TO KWA P700, TURN LEFT TO NTABANKULU RESER WITH P700 LOADING AND OFF LOADING A G THE ROAD AND TURN BACK TO P700 PR DFF LOADING ALONG THE ROAD AND TURI	RINCESS MAGOGO AND TURN LEFT TO JOIN KING CETSHWAYO HIGHWAY \P700 PASS RITY SCHOOL, TURN LEFT TO NTILINGWE RESERVE LOADING AND OFF LOADING ALONG THUTHU, PROCEED TO NKONJANE LOADING AND OFF LOADING ALONG THE ROAD, AND VE LOADING AND OFF LOADING ALONG THE ROAD. TURN BACK TO P700 PROCEED TO LONG THE ROAD, TURN RIGHT WITH D1702 TO NJOMELWANE RESERVE LOADING AND OFF OCEED AND PASS NHLUNGWANE HIGH SCHOOL TURN LEFT TO ZILULWANE RESERVE N BACK TO P700 TURN RIGHT WITH D1733 TO NQULWANE RESERVE LOADING AND OFF D AND TURN LEFT WITH HLUSHWANA PRIMARY SCHOOL TO BHEKIMBAZO RESERVE AND UTE.
12.15	FROM ULUNDI F	16 - ULUNDI TO OKHUKHO (LOCAL) 'LAZA TAXI RANK TURN RIGHT TO JOIN PF 'ETSHWAYO/P700 PASS MGABABA RESER DI PLAZA TAXI RANK USING THE SAME RO	RINCESS MAGOGO STREET, AND TURN LEFT TO JOIN KING DINIZULU HIGHWAY AND TURN VE LOADING AND OFF LOADING ALONG THE ROAD PROCEED TO OKHUKHO MINE AND TURN UTE.
12.16	FROM ULUNDI F	RESERVE LOADING AND OFF LOADING ALC	RINCESS MAGOGO STREET AND TURN LEFT TO KING CETSHWAYO\P700 AND TURN RIGHT DNG THE ROAD PASS TSHENILOLWAZI SCHOOL PROCEED TO DUMANENI AND PASS OL AND TURN BACK TO ULUNDI-PLAZA TAXI RANK USING THE SAME ROUTE.
12.17	FROM ULUNDI-F	YO AND TURN LEFT WITH D1700 PROCEE	SS MAGOGO STREET AND TURN LEFT TO KING DINIZULU HIGHWAY AND TURN LEFT TO D TO HLOPHEKHULU TURN RIGHT TO D1715 PASS KWAGIJIMA STORE AND TURN BACK AND K TO ULUNDI-PLAZA TAXI RANK USING THE SAME ROUTE.
12.18	FROM ULUNDI F HIGHWAY PROC LOADING AND C P52/R66 AND TU TO EZIMFABENI ROAD, PROCEE LOADING ALON THULASIZWE R HOSPITAL AND	SEED TO JOIN P522, PROCEED TO MADAKA OFF LOADING ALONG THE ROAD, PROCEE IRN LEFT WITH P487 TO KWACEZA PROC RESERVE LOADING AND OFF LOADING AND D TO DAMBA RESERVE LOADING AND OFF G THE ROAD, PROCEED TO KWA BRUSH R ESERVE LOADING AND OFF LOADING ALO	SHT TO JOIN PRINCESS MAGOGO STREET AND TURN RIGHT TO JOIN KING DINUZULU RESERVE LOADING AND OFF LOADING ALONG THE ROAD, PROCEED TO NDINDE RESERVE D TO MAME RESERVE, LOADING AND OFF LOADING ALONG THE ROAD PROCEED WITH SEED TO PHANGODE RESERVE LOADING AND OFF LOADING ALONG THE ROAD, PROCEED ONG THE ROAD, PROCEED TO DLABANE RESERVE LOADING AND OFF LOADING ALONG THE E LOADING ALONG THE ROAD, PROCEED TO NHLONGA RESERVE LOADING AND OFF ESERVE LOADING AND OFF LOADING ALONG THE ROAD, PROCEED NG THE ROAD, PROCEED TO MALONG ALESRAVE LOADING AND OFF ESERVE LOADING AND OFF LOADING ALONG THE ROAD, TURN WITH 01722 TO NG THE ROAD, PROCEED TO KWADUVELA RESERVE, AND TURN LEFT TO THULASIZWE ED TO MPHONGOZINI SCHOOL LOADING AND OFF LOADING ALONG THE ROAD, AND BACK TO
12.19	FROM ULUNDI- LEFT TO JOIN P KWAMAHLEZA F TO JOIN P704,F OGODWENI RES TURN BACK WI	244 AND PROCEED PASS NKONJENI ARE/ RESERVE AND TURN RIGHT TO JOIN 2292,1 ROCEED AND PASS IDLEBE STORE AND T SERVE PROCEED TO D1718 AND TURN RI	L) NCESS MAGOGO STREET AND TURN RIGHT TO JOIN KING DINIZULU HIGHWAY AND TURN A, AND PROCEED TO MHLAHLANE RESERVE AND TURN RIGHT TO JOIN P704 PROCEED TO PROCEED TO GOQO RESERVE, PROCEED TO KWANGENETSHENI RESERVE AND TURN BACK URN RIGHT TO D1718, PASS IDLEBE SCHOOL AND TURN RIGHT WITH 2293 PROCEED TO GHT WITH P704 PASS MWELASE PRIMARY SCHOOL PROCEED TO MLOVU RESERVE AND ISITETEMU RESERVE LOADING AND OFF LOADING ALONG THE ROAD AND TURN BACK TO
12.20	FROM ULUNDI F TO P522 PASS N ROAD PROCEE LOADING AND O	NDINDE RESERVE PROCEED PASS KWAMA D PASS SONKESHANA PRIMARY SCHOOL DFF LOADING ALONG THE ROAD PROCEEL	RINCESS MAGOGO STREET AND TURN RIGHT TO JOIN KING DINIZULU HIGHWAY PROCEED WIE TURN LEFT WITH D1820 TO OSUTU RESERVE LOADING AND OFF LOADING ALONG THE LOADING AND OFF LOADING ALONG THE ROAD ,PROCEED AND PASS OSUTHU SCHOOL) AND PASS QUEEN KAMSWELI SCHOOL LOADING AND OFF LOADING ALONG THE ROAD F LOADING ALONG THE ROAD AND TURN BACK TO ULUNDI PLAZA TAXI RANK USING THE
12.21	FROM ULUNDI F TURN RIGHT TO LANDULWAZI P) JOIN R34 LOADING AND OFF LOADING AL RIMARY SCHOOL AND PROCEED TO ESIGO RIMARY SCHOOL LOADING AND OFF LOAD	IN PRINCESS MAGOGO STREET AND TURN LEFT TO JOIN KING DINIZULU HIGHWAY AND ONG THE ROAD PROCEED AND PASS MAKHOSINI RESERVE AND TURN RIGHT TO DDIPHOLA RESERVE LOADING AND OFF LOADING ALONG THE ROAD, PROCEED AND PASS ING ALONG THE ROAD AND TURN BACK TO ULUNDI PLAZA TAXI RANK USING THE SAME
12.22	FROM ULUNDI F PROCEED TO U PROCEED AND STORE LOADIN LOADING ALON PENTECOSTAL	LUNDI 19 WITH P52 AND TURN RIGHT TO J CROSS MAPHOMA BRIDGE PASS MPOFAZ S AND OFF LOADING ALONG THE ROAD PI G THE ROAD AND TURN LEFT PASS MPUN CHURCH LOADING AND OFF LOADING ALC	IN PRINCESS MAGOGO STREET AND TURN LEFT TO JOIN KING DINIZULU HIGHWAY OIN R34, PROCEED TO EMAKHOSINI RESERVE LOADING AND OFF LOADING ALONG THE ANA CRÈCHE PROCEED TO P47 AND TURN RIGHT TO DENNY DALTON PASS MDUMEZWENI ROCEED AND TURN RIGHT WITH PASS BUHLEBELANGA SCHOOL LOADING AND OFF GAMHLOPHE POLICE STATION LOADING AND OFF LOADING ALONG THE ROAD PASS NG THE ROAD PROCEED WITH D'142 LOADING AND OFF LOADING ALONG THE ROAD AND VE AND TURN BACK TO ULUNDI-PLAZA TAXI RANK USING THE SAME ROUTE.
12.23	FROM ULUNDI - PROCEED TO U OFF LOADING A PROCEED TO P	LUNDI 19 WITH R 66 TO JOIN R34 PASS EM LONG THE ROAD PROCEED WITH P432 TO 250,LOADING AND OFF LOADING ALONG T	ANCE) OIN PRINCESS MAGOGO STREET AND TURN LEFT TO JOIN KING DINIZULU HIGHWAY, AND IAKHOSINI RESERVE AND TURN LEFT TO BABANANGO RESERVE WITH P432 LOADING AND O BABANAGO PASS KONINGSDAL FARM PROCEED AND CROSS MPEMBENI BRIDGE HE ROAD TURN RIGHT TO JOIN P48 PROCEED TO BABANANGO LOADING AND OFF LOADING TO BABANANGO TAXI RANK AND TURN BACK TO ULUNDI –PLAZA TAXI RANK USING THE
12.24	FROM ULUNDI-F TO JOIN P522,P LOADING ALON LEFT TO KWA-C LOADING AND C DAMBA RESERV PROCEED TO K LOADING ALON	ROCEED TO MADAKA RESERVE LOADING G THE ROAD, PROCEED TO MAME RESER' EZA PROCEED TO PHANGODE RESERVE I JFF LOADING ALONG THE ROAD, PROCEE /E LOADING AND OFF LOADING ALONG TH WA-BRUSH RESERVE LOADING AND OFF I	INCESS MAGOGO STREET AND TURN RIGHT TO JOIN KING DINIZULU HIGHWAY PROCEED AND OFF LOADING ALONG THE ROAD, PROCEED TO NDINDE RESERVE LOADING AND OFF VE, LOADING AND OFF LOADING ALONG THE ROAD PROCEED WITH P5221 R66 AND TURN LOADING AND OFF LOADING ALONG THE ROAD, PROCEED TO EZIMFABENI RESERVE, D TO DLABANE RESERVE LOADING AND OFF LOADING ALONG THE ROAD, PROCEED TO IE ROAD, PROCEED TO NHLONGA RESERVE LOADING AND OFF LOADING ALONG THE ROAD, OADING ALONG THE ROAD, TURN WITH D172 TO THULASIZWE RESERVE LOADING AND OFF RESERVE PROCEED TO P487 TURN RIGHT TO JOIN R34, TURN RIGHT AND PROCEED TO

-

		transport Department: Transport Province of KwaZulu-Natal	GAZETTE LGKZNG28-2021-NOV REGION: ALL
12.25	FROM ULUNDI T JOIN P522 PROO PROCEED TO F PROCEED TO T PROCEED TO T RIGHT TO JOIN VOLKRUST PRO	CEED TO MADAKA RESERVE, PROCEED HANGODE RESERVE, PROCEED TO EZI HLONGA RESERVE, PROCEED TO KWAE HULASIZWE\CEZA HOSPITAL, PROCEED R34, AND TURN RIGHT TOWARDS VRYH	ESS MAGOGO STREET AND TURN RIGHT TO JOIN KING DINIZULU HIGHWAY AND TURN LEFT TO TO MAME RESERVE, PROCEED WITH P522/R66 AND TURN LEFT TO P487 TO KWACEZA MFABENI RESERVE, PROCEED TO DLABANE RESERVE PROCEED, TO DAMBA RESERVE BRUSH RESERVE, TURN WITH D1722 TO RESERVE, PROCEED TO KWADUVELA RESERVE TO MHONGOZINI SCHOOL PROCEED TO KWADUVELA LOADING PROCEED TO P487, TURN EID, AND TURN LEFT TO JOIN R33 TURN RIGHT PROCEED TO JOIN N11 PROCEED TO EED TO M2 PROCEED TO JOIN RSIK STREET PROCEED TO PARK CITY RANK, LOADING AND
12.26	FROM ULUNDI F		PRINCESS MAGOGO STREET AND TURN LEFT TO JOIN KING DINUZULU AND TURN LEFT TO ROCEED TO DUMANENI RESERVE LOADING AND OFFLOADING AND BACK THROUGH THE SAME
12.27	FROM ULUNDI T ULUNDI 19 AND		ESŚ MAGOGO AND TURN LEFT TO JOIN KING DINIZULU HIGHWAY JOIN R66, PROCEED TO D TURN LEFT TO JOIN R33, TURN LEFT AND PROCEED WITH R33 TO DUNDEE AND TURN RIGHT
12.28	FROM ULUNDI F JOIN R34 PROC LEFT TO JOIN P	EED AND TURN LEFT TO JOIN R 33 AND 483 TURN LEFT TO JOIN N11 TURN RIGH	TANCE) PRINCESS MAGOGO TURN LEFT TO JOIN KING DINUZULU HIGHWAY JOIN R66 TURN RIGHT TO TURN LEFT PROCEED AND TURN RIGHT AT BLOOD RIVER INTERSECTION, PROCEED TURN IT TO JOIN ALLEN STREET JOIN MURCHISON STREET AND TURN TO NEWCASTLE TAXI RANK ICK UP PASSENGERS AND RETURN TO ULUNDI USING THE SAME ROUTE.
12.29	FROM ULUNDI 1 19 TURN RIGHT	TO JOIN R34, PROCEED TO R33, PROCE	ANCE) ESS MAGOGO STREET, TURN LEFT TO JOIN KING DINUZULU HIGHWAY, PROCEED TO ULUNDI EED TO DUNDEE PROCEED TO R602, PROCEED TO N11 BECOMING NEWCASTLE ROAD, ET OFF LOADING AND LOADING AND BACK TO ULUNDI USING THE SAME ROUTE.

and the second

		transport		GAZETTE
2		Department: Transport Province of KwaZulu-Natal		LGKZNG28-2021-NOV REGION: ALL
	Application New	nber: APP0046568		Gazette Number: LGKZNG28-2021-NOV
1) 3)	Applicant: B NE ID NO. 5401295	DLOVU	2) 4)	Applicant Address: PO BOX 181 ULUNDI KWAZULU NATAL
5)	Existing Licenc ID NO. NOT APP	e Holder: NOT APPLICABLE PLICABLE	6)	3838 Existing Licence Holder Address: NOT APPLICABLE
7)	Type of applica	tion: ADD AUTHORISATIONS/ROUTES	8)	Operating Licence Number: LGKZN0803001392
9)	Vehicle Type: N	IINIBUS	10)	1 X 15 (SEATED) + 0 (STANDING)
11)	Region: ZULUL			
12.1	FROM ULUNDI F GUMEDE STREI LOADING AND (JRN TO JOIN ESERVOIR T	
12.2	FROM ULUNDI F	G THE ROAD STRAIGHT AND PASS MAQHINGA HIGH SCI	HOOL TURN	KING DINIZULU STRAIGHT TO MKHAZANE LOADING AND OFF- RIGHT TOWARDS GODLUMKHONTO PRIMARY SCHOOL AND TURN TURN BACK TO ULUNDI PLAZA TAXI RANK USING THE SAME
12.3	FROM ULUNDI F	28 - ULUNDI TO UNIT A (LOCAL) PLAZA TAXI RANK TURN RIGHT TO JOIN PRINCESS MAG(AD TURN LEFT TO JOIN MFOLOZI STREET AND TURN BA		JRN LEFT TO JOIN KING DINIZULU STREET, TURN LEFT TO JOIN NDI PLAZA TAXI RANK USING THE SAME ROUTE.
12.4	FROM ULUNDI F PASS UNIT C LO SECTION D AND	DADING AND OFF LOADING ALONG THE ROAD PASS, PRI D TURN LEFT TO JOIN DR. DENNIS MADIDE STREET PRO N RIGHT TO JON F.T MDLALOSE STREET LOADING AND	INCE DABUL CEEDING TO	T AND TURN LEFT JOIN KING ZWELITHINI STREET PROCEED AND AMANZI SCHOOL TURN RIGHT TO JOIN KING SHAKA STREET TO DEMTHONJANENI STREET LOADING AND OFF LOADING ALONG IG ALONG THE ROAD. TURN BACK TO ULUNDI PLAZA TAXI RANK
12.5	FROM ULUNDI F		URN RIGHT	JRN RIGHT TO JOIN KING DINIZULU ROAD LOADING AND OFF TO JOIN P702 LOADING AND OFF LOADING ALONG THE ROAD K USING THE SAME ROUTE.
12.6	FROM ULUNDI F JOIN P244\MAY PROCEED TO K LOADING ALON	WANE-MASHONA JUNCTION TURN RIGHT WITH D1721 T WAPHINDANGENE RESERVE LOADING AND OFF LOADIN	O NKONJEN	ET AND TURN RIGHT TO JOIN KING DINIZULU AND TURN LEFT TO I HOSPITAL LOADING AND OFF LOADING ALONG THE ROAD HE ROAD, PROCEED TO KWANGILAZI STORE LOADING AND OFF 'A AND TURN RIGHT WITH P244 BACK TO ULUNDI PLAZA TAXI
12.7	FROM ULUNDI F	4 PROCEED TO MHLAHLANE RESERVE LOADING AND OF	FF LOADING	T AND TURN RIGHT TO JOIN KING DINIZULU STREET AND TURN ALONG THE ROAD, PASS THWASANE HIGH SCHOOL PROCEED TO BACK TO ULUNDI PLAZA TAXI RANK USING THE SAME ROUTES.
12.8	FROM ULUNDI RIGHT TO JOIN ROAD AND PRO ALONG THE RO LOMO RESERV PROCEED WITH	P702 PROCEED AND PASS MASHONA, PASS ST FRANSI: CCEED TO XOLO LOADING AND OFF LOADING ALONG TH AD AND TURN LEFT TO XASANA RESERVE LOADING ANI E LOADING AND OFF LOADING ALONG THE ROAD ,PROC	S, PASS KW/ HE ROAD PF D OFF LOAD EED TO ISIF DING ALONG	T AND TURN RIGHT TO JOIN KING DINIZULU HIGHWAY AND TURN AVUTHELA RESERVE, LOADING AND OFF LOADING ALONG THE ROCEED TO ISPHIVA RESERVELOMO LOADING AND OFF LOADING ING ALONG THE ROAD AND TURN BACK TO P702 PROCEED TO HIVA RESERVE LOADING AND OFF LOADING ALONG THE ROAD THE ROAD AND PASS MTHUNZIWOXOLO SCHOOL PROCEED INDI PLAZA TAXI RANK USING THE SAME ROUTE.
12.9	FROM ULUNDI F RIGHT TO JOIN RESERVE LOAD	P702 AND PROCEED TO NTANDAKUWELA RESERVE LOA	ADING AND (O SANGOYA	T AND TURN RIGHT TO JOIN KING DINIZULU HIGHWAY, TURN DFF LOADING ALONG THE ROAD, PROCEED TO MANEKWANE NE RESERVE LOADING AND OFF LOADING AND OFF LOADING IE ROUTE.
12.10	FROM ULUNDI-I WITH P702 AND			ET AND TURN RIGHT TO JOIN KING DINIZULU AND TURN RIGHT NG THE ROAD, PASS WELA PRIMARY SCHOOL AND TURN BACK
12.11	FROM ULUNDI -	20 - ULUNDI TO ZONDELA (LOCAL) - PLAZA TAXI RANK TURN LEFT TO JOIN PRINCESS MAG NDE STREET, PASS KING MAGEBA PUBLIC SCHOOL AND		JRN LEFT TO JOIN KING ZWELITHINI ROAD, AND TURN RIGHT TO LUNDI –PLAZA TAXI RANK WITH SAME ROUTE.
12.12	FROM ULUNDI - KING CETSHWA		GAYE PRIMA	ET, AND TURN LEFT TO JOIN KING DINIZULU, TURN LEFT TO JOIN ARY SCHOOL AND PASS THOKOZA STORE LOADING AND OFF WITH SAME ROUTE TO ULUNDI-PLAZA TAXI RANK.
12.13	FROM ULUNDI-I JOIN KING CET	18 - ULUNDI TO EZIHLABENI (LOCAL) PLAZA TAXI RANK TURN RIGHT TO JOIN PRINCESS MAG SHWAYO)P700 PASS ONDINI MUSEUM TURN LEFT TO NE TAXI RANK WITH SAME ROUTE.	OGO STREE DAYINI AND E	T AND TURN LEFT TO JOIN KING DINIZULU AND TURN LEFT TO JACK TO JOIN P700 TOWARDS EZIHLABENI RESERVE AND BACK TO

		transport	GAZETTE
235		Department:	
1	XXX	Transport	LGKZNG28-2021-NOV
	Sunday State	Province of KwaZulu-Natal	REGION: ALL
12.14	FROM ULUNDI - NQUNQE PRIMA THE ROAD AND TURN BACK TO DINDI RESERVE LOADING ALONG LOADING ALONG	RY SCHOOL, PASS MLABA TRIBAL AUTT TURN BACK TO P700 TURN LEFT TO KW P700, TURN LEFT TO NTABANKULU RESE WITH P700 LOADING AND OFF LOADING 3 THE ROAD AND TURN BACK TO P700 F JFF LOADING ALONG THE ROAD AND TU	PRINCESS MAGOGO AND TURN LEFT TO JOIN KING CETSHWAYO HIGHWAY \P700 PASS IORITY SCHOOL, TURN LEFT TO NTILINGWE RESERVE LOADING AND OFF LOADING ALONG ATHUTHU, PROCEED TO NKONJANE LOADING AND OFF LOADING ALONG THE ROAD, AND RVE LOADING AND OFF LOADING ALONG THE ROAD. TURN BACK TO P700 PROCEED TO A LONG THE ROAD, TURN RIGHT WITH D1702 TO NJOMELWANE RESERVE LOADING AND OFF ROCEED AND PASS NHLUNGWANE HIGH SCHOOL TURN LEFT TO ZILVUANE RESERVE RN BACK TO P700 TURN RIGHT WITH D1733 TO NQULWANE RESERVE LOADING AND OFF ED AND TURN LEFT WITH HLUSHWANA PRIMARY SCHOOL TO BHEKIMBAZO RESERVE AND OUTE.
12.15	FROM ULUNDI P LEFT TO KING C		PRINCESS MAGOGO STREET, AND TURN LEFT TO JOIN KING DINIZULU HIGHWAY AND TURN RVE LOADING AND OFF LOADING ALONG THE ROAD PROCEED TO OKHUKHO MINE AND TURN OUTE.
12.16	FROM ULUNDI P TO DUMANENI F	RESERVE LOADING AND OFF LOADING A	PRINCESS MAGOGO STREET AND TURN LEFT TO KING CETSHWAYO\P700 AND TURN RIGHT LONG THE ROAD PASS TSHENILOLWAZI SCHOOL PROCEED TO DUMANENI AND PASS OOL AND TURN BACK TO ULUNDI-PLAZA TAXI RANK USING THE SAME ROUTE.
12.17	FROM ULUNDI-F KING CETSHWA	YO AND TURN LEFT WITH D1700 PROCE	ESS MAGOGO STREET AND TURN LEFT TO KING DINIZULU HIGHWAY AND TURN LEFT TO ED TO HLOPHEKHULU TURN RIGHT TO D1715 PASS KWAGIJIMA STORE AND TURN BACK AND CK TO ULUNDI-PLAZA TAXI RANK USING THE SAME ROUTE.
12.18	FROM ULUNDI F HIGHWAY PROC LOADING AND C P52/R66 AND TU TO EZIMFABENI ROAD, PROCEE LOADING ALONG THULASIZWE RE HOSPITAL AND	EED TO JOIN P522,PROCEED TO MADA IFF LOADING ALONG THE ROAD, PROCE IRN LEFT WITH P487 TO KWACEZA PR RESERVE LOADING AND OFF LOADING D TO DAMBA RESERVE LOADING AND O THE ROAD,PROCEED TO KWA BRUSH SERVE LOADING AND OFF LOADING AL	IGHT TO JOIN PRINCESS MAGOGO STREET AND TURN RIGHT TO JOIN KING DINUZULU (A RESERVE LOADING AND OFF LOADING ALONG THE ROAD, PROCEED TO NDINDE RESERVE ED TO MAME RESERVE, LOADING AND OFF LOADING ALONG THE ROAD PROCEED WITH DOCEED TO PHANGODE RESERVE LOADING AND OFF LOADIND ALONG THE ROAD, PROCEED ALONG THE ROAD,PROCEED TO DLABANE RESERVE LOADING AND OFF LOADING AND OFF CADDING ALONG THE ROAD, PROCEED TO NHLONGA RESERVE LOADING AND OFF RESERVE LOADING AND OFF LOADING ALONG THE RESERVE LOADING AND OFF LOADING ALONG THE RESERVE LOADING AND OFF LOADING AND OFF ONG THE ROAD, PROCEED TO KWADUVELA RESERVE, AND TURN LEFT TO THULASIZWE EED TO MPHONGOZINI SCHOOL LOADING AND OFF LOADING ALONG THE ROAD AND BACK TO
12.19	FROM ULUNDI-T LEFT TO JOIN P KWAMAHLEZA F TO JOIN P704,P OGODWENI RES TURN BACK WIT	244 AND PROCEED PASS NKONJENI AR RESERVE AND TURN RIGHT TO JOIN 229 ROCEED AND PASS IDLEBE STORE AND SERVE PROCEED TO D1718 AND TURN	IAL) INCESS MAGOGO STREET AND TURN RIGHT TO JOIN KING DINIZULU HIGHWAY AND TURN EA, AND PROCEED TO MHLAHLANE RESERVE AND TURN RIGHT TO JOIN P704 PROCEED TO 2,PROCEED TO GOQO RESERVE, PROCEED TO KWANGENETSHENI RESERVE AND TURN BACK TURN RIGHT TO D1718, PASS IDLEBE SCHOOL AND TURN RIGHT WITH 2293 PROCEED TO RIGHT WITH P704 PASS MWELASE PRIMARY SCHOOL PROCEED TO MLOVU RESERVE AND D ISITETEMU RESERVE LOADING AND OFF LOADING ALONG THE ROAD AND TURN BACK TO
12.20	FROM ULUNDI P TO P522 PASS N ROAD PROCEE LOADING AND C	IDINDE RESERVE PROCEED PASS KWAN D PASS SONKESHANA PRIMARY SCHOC PFF LOADING ALONG THE ROAD PROCEI	PRINCESS MAGOGO STREET AND TURN RIGHT TO JOIN KING DINIZULU HIGHWAY PROCEED MAME TURN LEFT WITH D1820 TO OSUTU RESERVE LOADING AND OFF LOADING ALONG THE L LOADING AND OFF LOADING ALONG THE ROAD ,PROCEED AND PASS OSUTHU SCHOOL ED AND PASS QUEEN KAMSWELI SCHOOL LOADING AND OFF LOADING ALONG THE ROAD FF LOADING ALONG THE ROAD AND TURN BACK TO ULUNDI PLAZA TAXI RANK USING THE
12.21	FROM ULUNDI P TURN RIGHT TO LANDULWAZI P	I JOIN R34 LOADING AND OFF LOADING A RIMARY SCHOOL AND PROCEED TO ESI RIMARY SCHOOL LOADING AND OFF LOA	OIN PRINCESS MAGOGO STREET AND TURN LEFT TO JOIN KING DINIZULU HIGHWAY AND ALONG THE ROAD PROCEED AND PASS MAKHOSINI RESERVE AND TURN RIGHT TO GODIPHOLA RESERVE LOADING AND OFF LOADING ALONG THE ROAD, PROCEED AND PASS IDING ALONG THE ROAD AND TURN BACK TO ULUNDI PLAZA TAXI RANK USING THE SAME
12.22	FROM ULUNDI P PROCEED TO UI PROCEED AND STORE LOADING LOADING ALONG PENTECOSTAL	LUNDI 19 WITH P52 AND TURN RIGHT TC CROSS MAPHOMA BRIDGE PASS MPOF/ 3 AND OFF LOADING ALONG THE ROAD 3 THE ROAD AND TURN LEFT PASS MPU CHURCH LOADING AND OFF LOADING A	OIN PRINCESS MAGOGO STREET AND TURN LEFT TO JOIN KING DINIZULU HIGHWAY JOIN R34, PROCEED TO EMAKHOSINI RESERVE LOADING AND OFF LOADING ALONG THE IZANA CRÈCHE PROCEED TO P47 AND TURN RIGHT TO DENNY DALTON PASS MDUMEZWENI PROCEED AND TURN RIGHT WITH PASS BUHLEBELANGA SCHOOL LOADING AND OFF NGAMHLOPHE POLICE STATION LOADING AND OFF LOADING ALONG THE ROAD PASS LONG THE ROAD PROCEED WITH D 3142 LOADING AND OFF LOADING ALONG THE ROAD AND RVE AND TURN BACK TO ULUNDI-PLAZA TAXI RANK USING THE SAME ROUTE.
12.23	FROM ULUNDI – PROCEED TO U OFF LOADING A PROCEED TO P ALONG THE RO SAME ROUTE.	LUNDI 19 WITH R 66 TO JOIN R34 PASS E LONG THE ROAD PROCEED WITH P432 2 250,LOADING AND OFF LOADING ALONG AD,PASS BABANANGO VILLAGE PROCEE	JOIN PŔINCESS MAGOGO STREET AND TURN LEFT TO JOIN KING DINIZULU HIGHWAY, AND MAKHOSINI RESERVE AND TURN LEFT TO BABANANGO RESERVE WITH P432 LOADING AND TO BABANAGO PASS KONINGSDAL FARM PROCEED AND CROSS MPEMBENI BRIDGE THE ROAD TURN RIGHT TO JOIN P48 PROCEED TO BABANANGO LOADING AND OFF LOADING ED TO BABANANGO TAXI RANK AND TURN BACK TO ULUNDI –PLAZA TAXI RANK USING THE
12.24	FROM ULUNDI-F TO JOIN P522,PF LOADING ALONG LEFT TO KWA-C LOADING AND C DAMBA RESERV PROCEED TO K LOADING ALONG	ROCEED TO MADAKA RESERVE LOADIN 3 THE ROAD, PROCEED TO MAME RESE EZA PROCEED TO PHANGODE RESERVI IFF LOADING ALONG THE ROAD, PROCE (E LOADING AND OFF LOADING AND OFF WA-BRUSH RESERVE LOADING AND OFF	RINCESS MAGOGO STREET AND TURN RIGHT TO JOIN KING DINIZULU HIGHWAY PROCEED 3 AND OFF LOADING ALONG THE ROAD, PROCEED TO NDINDE RESERVE LOADING AND OFF RVE, LOADING AND OFF LOADING ALONG THE ROAD PROCEED WITH P\$22\ R66 AND TURN 1 LOADING AND OFF LOADING ALONG THE ROAD, PROCEED TO EZIMFABENI RESERVE, ED TO DLABANE RESERVE LOADING AND OFF LOADING ALONG THE ROAD, PROCEED TO THE ROAD, PROCEED TO NHLONGA RESERVE LOADING AND OFF LOADING ALONG THE ROAD, 1 LOADING ALONG THE ROAD, TURN WITH D172 TO THULASIZWE RESERVE ADDING AND OFF 1 RESERVE PROCEED TO P487 TURN RIGHT TO JOIN R34, TURN RIGHT AND PROCEED TO 1 RESERVE PROCEED TO

		transport Department: Transport Province of KwaZulu-N	Atal
12.25	FROM ULUNDI 1 JOIN P522 PROO PROCEED TO F PROCEED TO T PROCEED TO T RIGHT TO JOIN VOLKRUST PRO	TAXI RANK TURN RIGHT TO JOIN P ZEED TO MADAKA RESERVE, PRO HANGODE RESERVE, PROCEED TO HULASIZWE\CEZA HOSPITAL, PRC R34, AND TURN RIGHT TOWARDS ZCEED TO R23, PROCEED TO N3, F	DHANNESBURG (LONG DISTANCE) RINCESS MAGOGO STREET AND TURN RIGHT TO JOIN KING DINIZULU HIGHWAY AND TURN LEFT TO SEED TO MAME RESERVE, PROCEED WITH P522/R66 AND TURN LEFT TO P487 TO KWACEZA O EZIMFABENI RESERVE, PROCEED TO DLABANE RESERVE PROCEED, TO DAMBA RESERVE KWABRUSH RESERVE, TURN WITH D1722 TO RESERVE, PROCEED TO KWADUVELA CEED TO MHONGOZINI SCHOOL PROCEED TO KWADUVELA LOADING PROCEED TO P487, TURN VRYHEID, AND TURN LEFT TO JOIN R33 TURN RIGHT PROCEED TO JOIN N11 PROCEED TO ROCEED TO M2 PROCEED TO JOIN RISSIK STREET PROCEED TO PARK CITY RANK, LOADING AND K TO ULUNDI USING THE SAME ROUTE.
12.26	FROM ULUNDI F		.) IOIN PRINCESS MAGOGO STREET AND TURN LEFT TO JOIN KING DINUZULU AND TURN LEFT TO UM PROCEED TO DUMANENI RESERVE LOADING AND OFFLOADING AND BACK THROUGH THE SAME
12.27	FROM ULUNDI 1 ULUNDI 19 AND	TURN RIGHT TO JOIN R34 PROCEI	STANCE) RINCESS MAGOGO AND TURN LEFT TO JOIN KING DINIZULU HIGHWAY JOIN R66, PROCEED TO DO AND TURN LEFT TO JOIN R33, TURN LEFT AND PROCEED WITH R33 TO DUNDEE AND TURN RIGHT ACK TO ULUNDI USING THE SAME ROUTE.
12.28	FROM ULUNDI F JOIN R34 PROC LEFT TO JOIN P	EED AND TURN LEFT TO JOIN R 33 483 TURN LEFT TO JOIN N11 TUR	G DISTANCE) JOIN PRINCESS MAGOGO TURN LEFT TO JOIN KING DINUZULU HIGHWAY JOIN R66 TURN RIGHT TO AND TURN LEFT PROCEED AND TURN RIGHT AT BLOOD RIVER INTERSECTION, PROCEED TURN RIGHT TO JOIN ALLEN STREET JOIN MURCHISON STREET AND TURN TO NEWCASTLE TAXI RANK RS, PICK UP PASSENGERS AND RETURN TO ULUNDI USING THE SAME ROUTE.
12.29	FROM ULUNDI 1 19 TURN RIGHT	TO JOIN R34, PROCEED TO R33, F	DISTANCE) RINCESS MAGOGO STREET, TURN LEFT TO JOIN KING DINUZULU HIGHWAY, PROCEED TO ULUNDI ROCEED TO DUNDEE PROCEED TO R602, PROCEED TO N11 BECOMING NEWCASTLE ROAD, STREET OFF LOADING AND LOADING AND BACK TO ULUNDI USING THE SAME ROUTE.

		transport Department: Transport		GAZETTE LGKZNG28-2021-NOV REGION: ALL
	ALL STATE	Province of KwaZulu-Natal		REGION. ALL
3)	Applicant: S SIN ID NO. 7406075		2) 4)	Gazette Number: LGKZNG28-2021-NOV Applicant Address: P O BOX 1851 NONGOMA 3950
	Existing Licence ID NO. 61101066	e Holder: BE SIMELANI 610083	6)	Existing Licence Holder Address: PO BOX 1851 NONGOMA 3950
9)	Vehicle Type: M		8) 10)	Operating Licence Number: LGKZN0803000412 1 X 15 (SEATED) + 0 (STANDING)
11) 12.1	Region: ZULUL/	050355 - NONGOMA TO DURBAN		
	FROM AN APPR MELMOTH (NO I ESHOWE TOWN PASS GINGINDL PASS THROUGH TO DURBAN INT REACHING WAF	OVED NONGOMA TAXI RANK, TURN RIGHT TO NONG DROP OR PICK UP WILL BE MADE). PROCEED INTO R I TURN LEFT TO TOTAL GARAGE (WHICH IS REFRES) OVU (NO BORO PO RICK UP WILL BE MADE). AND PR I UMVOTI PLAZA AND PASS BALLITO AND TURN INTC O ORDINANCE ROAD, TURN LEFT INTO SOLDIERS W WICK AVENUE, TURN RIGHT AND (DROP CAN BE MA	34 AND PASS N HMENT AREA. N ROCEED TO DOM RIGHT INTO M AY (DROP OFF DE AT MARKET	D INTO R66, PROCEED ALONG R66 AND PASS ULUNDI AND DUNDULU AND TURN RIGHT INTO R66 AND PASS ESHOWE. FROM O DROP OR PICK UP WILL BE MADE). PROCEED ALONG R66 AND ODWENI N2 ON-RAMP TURN RIGHT AND JOIN N2 TOLL ROAD, 4 (DROP MAY BE MADE, NO PICKUPS), AND PROCEED ALONG M4 AT THE KINGS GATE), TURN RIGHT INTO LEOPOLD ROAD NO PICK-UPS. PROCEED TO ALBERT ROAD AND TURN RIGHT TO NK. OFF LOAD, LOAD AND RETURN ALONG THE FORWARD ROUTE
	UMVOTI PLAZA	ED TAXI RANK IN NONGOMA FOLLOW ROUTE AS PER	GENI ROAD, TUF	P TO BALLITO, PROCEED ALONG N2 TOLL ROAD THROUGH IN LEFT AND DROP OFF AT THE DURBAN STATION, PROCEED TO ED ABOVE.
	ENGEN GARAG	ED TAXI RANK IN NONGOMA, PROCEED TO N2 TOLL F	ROAD (DROP W	LEFT INTO N3. PROCEED ALONG N3, EXIT TO M13. DROP-OFF AT LL BE MADE AT GREY STREET), PROCEED TO AN APPROVED
12.2	22076l2202BQ10	050359 - NONGOMA TO NEWCASTLE		
	TO R33 ALONG CAN BE MADE C	VRYHEID. PROCEED ALONG R33 AND BLOOD RIVIER	R T-JUNCTION T ND MADADENI (OME (DROP ONLY), AND TURN LEFT INTO R69, AND CROSS OVER JRN RIGHT INTO R34 PROCEED ALONG R34 TO UTRECHT (DROP NO DROP ONLY) AND PROCEED TO NEWCASTLE, INTO UTE IN REVERSE.
12.3	220761220761000	50361 - NONGOMA TO PONGOLA		
	MAGUDU ALON PONGOLA. OFF	G R66, AT THE T JUNCTION TURN LEFT ALONG N2 RC -LOAD, LOAD AND RETURN ALONG FORWARD ROUT	DAD, ENTERING	SS MAHLANGASI (DROP CAN BE MADE), AND PROCEED TO TOWN, AND TURN RIGHT TO THE APPROVED TAXI RANK IN
12.4				
	LEFT ALONG P2 OVER TO N2 TO ROUTE IN REVE	34, AND PASS EKUTHOKOZENI (PICK-UPS IS MADE MKHUZE MAIN ROAD AND TURN LEFT TO APPROVE RSE.	SUBJECT TO CO	NCTION AND TAKE RIGHT ALONG R618 AT SIPHAMBANWENI, TURN ONDITION 5 BELOW), PROCEED ALONG P234 TO N2 AND CROSS MKHUZE. OFFLOAD AND LOAD RETURN ALONG THE FORWARD
12.5		050363 - NONGOMA TO EMPANGENI		
	(NO PICK AND D MADE, NO PICK	PROP MADE), PROCEED TO MATUBATUBA, AT THE N2	2 JUNCTION, TU	RN RIGHT ALONG R618, AND PASS ALONG BUXEDEN AND HLABISA RN RIGHT INTO N2 AND PROCEED TO RICHARDS BAY (DROP IS PASSENGERS AT 'B' RANK AND PROCEED TO 'A' RANK. OFF-LOAD,
	WILL BE MADE (EMPANGENI 'A'	IA TAXI RANK, TURN RIGHT ALONG R66 AND PASS UL ONLY. PROCEED ALONG R34 TO NDUNDULU (DROP RANK AND RETURN ALONG THE FORWARD ROUTE II	ONLY), AND PRO	OR DROP) AND PROCEED TO MELMOTH ALONG R66 AND DROP OCEED ALONG R34 TO EMPANGENI. OFFLOAD AND LOAD AT
12.6		050364 - NONGOMA TO JOHANNESBURG		
	AND PASS VRYI PICK UP OR DR PICK), TURN LE INTO N3 SUBWA AND TURN LEFT STREET AND TU	HEID AND CROSS OVER INTO R33; AT BLOOD RIVIER OP WILL BE MADE). AT NEWCASTLE TURN RIGHT INT FT INTO R23 AND PROCEED TO STANDERTON, HEIDE YY AND TURN RIGHT INTO N3. PROCEED ALONG N3 TI I NTO M2. PROCEED ALONG M2 AND TURN LEFT INT JRN LEFT INTO AN APPROVED TAXI RANK. OFFLOAD	T JUNCTION TL ON11. PROCEE ELBERG AND BA O JOHANNESBI O RISSIK STREE	TO R618, PROCEED ALONG R618 INTO R69, PROCEED ALONG R69 IRN RIGHT INTO R34, AND PASS UTRECHT AND NEWCASTLE (NO D ALONG N11 TO VOLKRUST (REFRESHMENT POINT) (NO PICK UP LFOUR (DROP CAN BE MADE, NO PICKS UPS), AND PROCEED JRG, AND PASS BOKSBURG, VOSLOORUS (NO PICK OR DROP) ET, INTO WOLMARANS STREET, TURN RIGHT INTO WANDERERS RETURN ALONG THE FORWARD ROUTE IN REVERSE.
12.7		50365 - NONGOMA TO UMFOLOZI		
	L428 TO EZIMPI D1819 TO KWA- D1818 AND PRC PHANGODE ANI	SINI AREA (DROPPING ONLY) AND RETURN TO R66, F MINYA AREA, INTO R618, TURN RIGHT TO NONGOMA ICEED TO KWAMPUNZA AREA AND RETURN TO R66. D RETURN TO R66. PROCEED ALONG R66 TO MFEMF	PROCEEDING AI TOWN 2 INTO F PROCEED ALON ENI AREA, TURI	IG R66 AND PASS HOLINYOKA (DROPPING ONLY), TURN LEFT TO .ONG R66 TO DENGE AREA (DROP ONLY), TURN RIGHT INTO .K66 AND PROCEED TO KWA-GOMONDO AREA, TURN LEFT ALONG IG R66 TO ESIGANGENI AREA AND TURN RIGHT INTO D1821 TO N LEFT INTO P703 TO MATHENI AREA AND UKHUKHO AND RETURN .XI RANK AND RETURN ALONG THE FORWARD ROUTE IN

		transport Department: Transport Province of KwaZulu-Natal	GAZETTE LGKZNG28-2021-NOV REGION: ALL
12.8	220761220761000	50366 - NONGOMA TO MAPHOPHOMA	
	LEFT INTO D185 PASS MPUMALA BACK INTO D18	5 TO EKUVUKENI AREA AND RETURN BACK IN NGA AREA AND RETURN BACK INTO D1810. PF	MAIN ROAD, INTO ESIKHALENI AREAS TURN LEFT INTO D1810 TO MAPHOPHOMA. TURN TO D1810. PROCEED ALONG D1810 AND TURN RIGHT INTO D1853 TO SHELEZA AND ROCEED ALONG D1810 AND TURN LEFT INTO D1903 TO DABHAZI AREA AND RETURN ANYATHI AREA., INTO R618 AND PASS HLABISA AND PROCEED TO MAPHOPHOMA THE FORWARD ROUTE IN REVERSE.
12.9	220761220761000	50367 - NONGOMA TO BUXEDEN	
			PHAMBANWENI TURN RIGHT INTO D1801 TO ESIKHOKHWANENI, TURN RIGHT INTO NSINI AND PASS NJAMPELA AREA INTO D1810, TURN RIGHT INTO R66 INTO NONGOMA
	TO R618 AND PF	ED TAXI RANK IN NONGOMA UP TO R618 PROC	EED TO DUSHWINI, TURN LEFT INTO D1857 TO DONGOTHULI AREA, AND RETURN BACK I NITO D2032 TO MITHWADLANA AREA AND RETURN BACK INTO R618 TO BUXEDEN TAXI OUTE IN REVERSE.
12.10	220761220761000	50368 - NONGOMA TO USUTHU	
			66, AT ESIGANGENI AREA TURN RIGHT TO D1821 TO PHANGODE, TURN RIGHT INTO ID RETURN ALONG THE FORWARD ROUTE IN REVERSE.

4		transport Department: Transport Province of KwaZulu-Natal		GAZETTE LGKZNG28-2021-NOV REGION: ALL
1)	Application Nur	nber: APP0134181	2)	Gazette Number: LGKZNG28-2021-NOV
, 3)	Applicant: S SI ID NO. 7406075 Association: NO		4)	Applicant Address: P O BOX 1851 NONGOMA
5)	Existing Licenc ID NO. 6110106	e Holder: BE SIMELANI 610083	6)	3950 Existing Licence Holder Address: PO BOX 1851 NONGOMA 3950
)	Type of applica	tion: DECEASED TRANSFER	8)	Operating Licence Number: LGKZN0803000281
,))	Vehicle Type: M		0) 10)	1 X 15 (SEATED) + 0 (STANDING)
') 1)	Region: ZULUL		10)	
, 2.1	22076I2206YH10	0050369 - FROM NONGOMA TO ULUNDI AND F	ETURN	
2.2		0050370 - FROM NONGOMA TO MANDINI AND		
2.3		050371 - FROM NONGOMA TO MTUBATUBA A		
2.4		0050372 - NONGOMA TO HLABISA		
		IA TO HLABISA AND RETURN		
2.5		0050355 - NONGOMA TO DURBAN		
	ESHOWE TOWN PASS GINGINDL PASS THROUGH TO DURBAN INT REACHING WAF	I TURN LEFT TO TOTAL GARAGE (WHICH IS R .OVU (NO DROP OR PICK UP WILL BE MADE), H UMVOTI PLAZA AND PASS BALLITO AND TU TO ORDINANCE ROAD, TURN LEFT INTO SOLL RWICK AVENUE, TURN RIGHT AND (DROP CAI	EFRESHMENT AREA. N AND PROCEED TO DO RN INTO RIGHT INTO M DIERS WAY (DROP OFF N BE MADE AT MARKET	DUNDULU AND TURN RIGHT INTO R66 AND PASS ESHOWE. FROM O DROP OR PICK UP WILL BE MADE). PROCEED ALONG R66 AND ODWENI N2 ON-RAMP TURN RIGHT AND JOIN N2 TOLL ROAD, 4 (DROP MAY BE MADE, NO PICKUPS), AND PROCEED ALONG M4 AT THE KINGS GATE), TURN RIGHT INTO LEOPOLD ROAD NO PICK-UPS. PROCEED TO ALBERT ROAD AND TURN RIGHT TC NK. OFF LOAD, LOAD AND RETURN ALONG THE FORWARD ROUT
	UMVOTI PLAZA	ED TAXI RANK IN NONGOMA FOLLOW ROUTE	O UMNGENI ROAD, TUF	P TO BALLITO, PROCEED ALONG N2 TOLL ROAD THROUGH IN LEFT AND DROP OFF AT THE DURBAN STATION, PROCEED TO ED ABOVE.
	ENGEN GARAG	ED TAXI RANK IN NONGOMA, PROCEED TO N	ALICE ROAD (DROP W	LEFT INTO N3. PROCEED ALONG N3, EXIT TO M13. DROP-OFF AT LL BE MADE AT GREY STREET), PROCEED TO AN APPROVED
	22076I2202BQ10	0050359 - NONGOMA TO NEWCASTLE		
12.6	TO R33 ALONG			OME (DROP ONLY), AND TURN LEFT INTO R69, AND CROSS OVER
2.6			WENI AND MADADENI (JRN RIGHT INTO R34 PROCEED ALONG R34 TO UTRECHT (DROP NO DROP ONLY) AND PROCEED TO NEWCASTLE, INTO UTE IN REVERSE.
-	NEWCASTLE TA	ONLY). PROCEED ALONG R34 AND PASS OSIZ	WENI AND MADADENI (NO DROP ONLY) AND PROCEED TO NEWCASTLE, INTO
-	NEWCASTLE TA 22076I2207J510 FROM NONGON	DNLY). PROCEED ALONG R34 AND PASS OSIZ XXI RANK. OFF LOAD, LOAD AND RETURN ALC 050360 - NONGOMA TO VRYHEID MA TAXI RANK, TURN LEFT INTO R618, PROCE	WENI AND MADADENI (DNG THE FORWARD RC	NO DROP ONLY) AND PROCEED TO NEWCASTLE, INTO UTE IN REVERSE. OME (DROP CAN BE MADE ONLY), PROCEED ALONG R618 AND
12.7	NEWCASTLE TA 22076I2207J510 FROM NONGON TURN LEFT INT	DNLY). PROCEED ALONG R34 AND PASS OSIZ XXI RANK. OFF LOAD, LOAD AND RETURN ALC 050360 - NONGOMA TO VRYHEID MA TAXI RANK, TURN LEFT INTO R618, PROCE O R69, PROCEED ALONG TO VRYHEID TAXI R	WENI AND MADADENI (DNG THE FORWARD RC	NO DROP ONLY) AND PROCEED TO NEWCASTLE, INTO UTE IN REVERSE.
2.7	NEWCASTLE TA 2207612207J510 FROM NONGOM TURN LEFT INT 220761220761000 FROM NONGOM MAGUDU ALON	DNLY), PROCEED ALONG R34 AND PASS OSIZ IXI RANK. OFF LOAD, LOAD AND RETURN ALC 050360 - NONGOMA TO VRYHEID MA TAXI RANK, TURN LEFT INTO R618, PROCE O R69, PROCEED ALONG TO VRYHEID TAXI R J50361 - NONGOMA TO PONGOLA MA TAXI RANK, TURN RIGHT INTO R66, PROCE G R66, AT THE T JUNCTION TURN LEFT ALON	WENI AND MADADENI () NG THE FORWARD RO ED ALONG R618 TO NG ANK. OFFLOAD, LOAD / ED ALONG R66 AND P/ G N2 ROAD, ENTERING	NO DROP ONLY) AND PROCEED TO NEWCASTLE, INTO UTE IN REVERSE. OME (DROP CAN BE MADE ONLY), PROCEED ALONG R618 AND
2.7	NEWCASTLE TA 22076I2207J510 FROM NONGOM TURN LEFT INT 22076I22076I000 FROM NONGOM MAGUDU ALON PONGOLA. OFF	DNLY), PROCEED ALONG R34 AND PASS OSIZ IXI RANK. OFF LOAD, LOAD AND RETURN ALC 050360 - NONGOMA TO VRYHEID MA TAXI RANK, TURN LEFT INTO R618, PROCE O R69, PROCEED ALONG TO VRYHEID TAXI R 050361 - NONGOMA TO PONGOLA MA TAXI RANK, TURN RIGHT INTO R66, PROCE G R66, AT THE T JUNCTION TURN LEFT ALON -LOAD, LOAD AND RETURN ALONG FORWARI	WENI AND MADADENI () NG THE FORWARD RO ED ALONG R618 TO NG ANK. OFFLOAD, LOAD / ED ALONG R66 AND P/ G N2 ROAD, ENTERING	NO DROP ONLY) AND PROCEED TO NEWCASTLE, INTO UTE IN REVERSE. OME (DROP CAN BE MADE ONLY), PROCEED ALONG R618 AND IND RETURN ALONG FORWARD ROUTE IN REVERSE.
2.7	NEWCASTLE TA 22076I2207J510 FROM NONGOM TURN LEFT INT 22076I22076I000 FROM NONGOM MAGUDU ALON PONGOLA. OFF 22076I22077Z10 FROM NONGOM LEFT ALONG P2	DNLY), PROCEED ALONG R34 AND PASS OSIZ IXI RANK. OFF LOAD, LOAD AND RETURN ALC 050360 - NONGOMA TO VRYHEID MA TAXI RANK, TURN LEFT INTO R618, PROCE O R69, PROCEED ALONG TO VRYHEID TAXI R 050361 - NONGOMA TO PONGOLA MA TAXI RANK, TURN RIGHT INTO R66, PROCE G R66, AT THE T JUNCTION TURN LEFT ALON -LOAD, LOAD AND RETURN ALONG FORWARI 050362 - NONGOMA TO MKHUZE MA TAXI RANK, TURN LEFT TO MAIN ROAD AN 234, AND PASS EKUTHOKOZENI (PICK-UPS IS MKHUZE MAIN ROAD AND TURN LEFT TO AA	WENI AND MADADENI ()NG THE FORWARD RO EED ALONG R618 TO NG ANK. OFFLOAD, LOAD / G N2 ROAD, ENTERING D ROUTE IN REVERSE. D PROCEED TO THE JL MADE SUBJECT TO C	NO DROP ONLY) AND PROCEED TO NEWCASTLE, INTO UTE IN REVERSE. OME (DROP CAN BE MADE ONLY), PROCEED ALONG R618 AND IND RETURN ALONG FORWARD ROUTE IN REVERSE.
12.7 12.8 12.9	NEWCASTLE TA 22076I2207J510 FROM NONGOM TURN LEFT INT 22076I22076I000 FROM NONGOM MAGUDU ALON PONGOLA. OFF 22076I22077Z10 FROM NONGOM LEFT ALONG P2 OVER TO N2 TO ROUTE IN REVE	DNLY), PROCEED ALONG R34 AND PASS OSIZ IXI RANK. OFF LOAD, LOAD AND RETURN ALC 050360 - NONGOMA TO VRYHEID MA TAXI RANK, TURN LEFT INTO R618, PROCE O R69, PROCEED ALONG TO VRYHEID TAXI R 050361 - NONGOMA TO PONGOLA MA TAXI RANK, TURN RIGHT INTO R66, PROCE G R66, AT THE T JUNCTION TURN LEFT ALON -LOAD, LOAD AND RETURN ALONG FORWARI 050362 - NONGOMA TO MKHUZE MA TAXI RANK, TURN LEFT TO MAIN ROAD AN 234, AND PASS EKUTHOKOZENI (PICK-UPS IS MKHUZE MAIN ROAD AND TURN LEFT TO AA	WENI AND MADADENI ()NG THE FORWARD RO EED ALONG R618 TO NG ANK. OFFLOAD, LOAD / G N2 ROAD, ENTERING D ROUTE IN REVERSE. D PROCEED TO THE JL MADE SUBJECT TO C	NO DROP ONLY) AND PROCEED TO NEWCASTLE, INTO UTE IN REVERSE. OME (DROP CAN BE MADE ONLY), PROCEED ALONG R618 AND IND RETURN ALONG FORWARD ROUTE IN REVERSE. SS MAHLANGASI (DROP CAN BE MADE), AND PROCEED TO TOWN, AND TURN RIGHT TO THE APPROVED TAXI RANK IN NOTION AND TAKE RIGHT ALONG R618 AT SIPHAMBANWENI, TUF INDITION 5 BELOW), PROCEED ALONG P234 TO N2 AND CROSS
12.6 12.7 12.8 12.9	NEWCASTLE TA 22076I2207J510 FROM NONGOM TURN LEFT INT 22076I22076I000 FROM NONGOM MAGUDU ALON PONGOLA. OFF 22076I22077Z10 FROM NONGOM LEFT ALONG P2 OVER TO N2 TC ROUTE IN REVE 22076I2207XJ10 FROM NONGOM (NO PICK AND MADE, NO PICK	DNLY), PROCEED ALONG R34 AND PASS OSIZ IXI RANK. OFF LOAD, LOAD AND RETURN ALC 050360 - NONGOMA TO VRYHEID MA TAXI RANK, TURN LEFT INTO R618, PROCE 0 R69, PROCEED ALONG TO VRYHEID TAXI R 050361 - NONGOMA TO PONGOLA MA TAXI RANK, TURN RIGHT INTO R66, PROCE G R66, AT THE T JUNCTION TURN LEFT ALON -LOAD, LOAD AND RETURN ALONG FORWARI 050362 - NONGOMA TO MKHUZE MA TAXI RANK, TURN LEFT TO MAIN ROAD AN 24, AND PASS EKUTHOKOZENI (PICK-UPS IS 0 MKHUZE MAIN ROAD AND TURN LEFT TO AF IRSE. 050363 - NONGOMA TO EMPANGENI MA TAXI RANK TURN LEFT TO THE MAIN ROAD AND TO HONGOMA TO EMPANGENI MA TAXI RANK TURN LEFT TO THE MAIN ROAD MA TAXI RANK TURN LEFT TO THE MAIN ROAD	WENI AND MADADENI ()NG THE FORWARD RC ED ALONG R618 TO NG ANK. OFFLOAD, LOAD / G N2 ROAD, ENTERING D ROUTE IN REVERSE. D PROCEED TO THE JU S MADE SUBJECT TO CO PROVED TAXI RANK A D AT THE JUNCTION TU THE N2 JUNCTION, TU AND DROP OFF ONLY	NO DROP ONLY) AND PROCEED TO NEWCASTLE, INTO UTE IN REVERSE. OME (DROP CAN BE MADE ONLY), PROCEED ALONG R618 AND IND RETURN ALONG FORWARD ROUTE IN REVERSE. SS MAHLANGASI (DROP CAN BE MADE), AND PROCEED TO TOWN, AND TURN RIGHT TO THE APPROVED TAXI RANK IN NOTION AND TAKE RIGHT ALONG R618 AT SIPHAMBANWENI, TUF INDITION 5 BELOW), PROCEED ALONG P234 TO N2 AND CROSS

1		transpart		0 A 7FTTF		
2		transport		GAZETTE		
5		Department: Transport		LGKZNG28-2021-NOV		
4	Allottering State	Province of KwaZulu-Natal		REGION: ALL		
1)	Application Nur	nber: APP0134251	2)	Gazette Number: LGKZNG28-2021-NOV		
3)	Association: VRYHEID TAXI ASSOCIATION		4)	Applicant Address: P.O BOX 9774 VRYHEID 3100		
5)	Existing Licence ID NO. NOT APP	e Holder: NOT APPLICABLE PLICABLE	6)	Existing Licence Holder Address: NOT APPLICABLE		
7)	Type of applicat	tion: NEW OPERATING LICENCE	8)	Operating Licence Number: LGKZN0803000717		
9)	Vehicle Type: M		10)	1 X 15 (SEATED) + 0 (STANDING)		
11)	Region: ZULULA	AND				
12.1	2207J52100FK10	0047693 - VRYHEID PLAZA TAXI RANK TO NONGC	DMA			
	FROM VRYHEID R618, PASS NGO ROUTE	FROM VRYHEID PLAZA TAXI RANK INTO STRETCH CRESCENT ROAD, TURN LEFT INTO R66, CONTINUE WITH THE SAME ROAD, TURN RIGHT INTO R618, PASS NGOME POLICE STATION THEN TURN RIGHT INTO R66, PROCEED ALONG R66 INTO NONGOMA TAXI RANK AND RETURN USING THE SAME ROUTE				
12.2	2100M12206YW	10047695 - VRYHEID PLAZA TAXI RANK TO MAHL	ABATHINI			
	FROM PLAZA TA TURN RIGHT IN	FROM PLAZA TAXI RANK INTO CHURCH STREET, INTO R34 CONTINUE WITH THE SAME ROAD TURN LEFT INTO R66 AND CONTINUE WITH R66, THEN TURN RIGHT INTO MAHLABATHINI THEN PROCEED TO MASHONA TAXI RANK AND RETURN USING THE SAME ROUTE				
12.3	2100M121005B1	0047696 - VRYHEID PLAZA TAXI RANK TO EMPAN	IGENI			
	ROAD, PASS ME	FROM VRYHEID PLAZA TAXI RANK IN VRYHEID INTO STRETCH CRESCENT, TURN LEFT INTO EAST STREET INTO R34 AND CONTINUE WITH THE SAME ROAD, PASS MELMOTH TURN LEFT TO NKWALINI, CONTINUE THE SAME ROAD AND TURN RIGHT INTO EMPANGENI TAXI RANK AND RETURN. RETURN JOURNEY: SAME AS FORWARD JOURNEY.				
12.4	2100M12206LS1	0047697 - VRYHEID PLAZA TAXI RANK TO DURBA	AN .			
	PASS GINGINDL AND TURN RIGH INTO UMGENI R	FROM VRYHEID PLAZA TAXI RANK LEFT INTO EAST STREET INTO R34 AND CONTINUE ALONG R34, PASS MELMOTH JOINING R66, PASS ESHOWE, PASS GINGINDLOVU TILL JOIN N2 PROCEED ALONG N2, PASS BALLITO THEN CONTINUE ALONG THE COAST THEN TURN LEFT INTO UMGENI ROAD AND TURN RIGHT INTO LEOPARD STREET THEN JOIN BEREA ROAD, CONTINUE INTO NEW MARKET TURN INTO OLD FORT ROAD THEN TURN LEFT INTO UMGENI ROAD AGAIN INTO NEW DURBAN STATION TAXI RANK AND RETURN. RETURN JOURNEY: SAME AS FORWARD JOURNEY				
12.5	2100M12100HB1	0047698 - VRYHEID PLAZA TO PONGOLA				
	FROM VRYHEID R69 THEN TURN	PLAZA TAXI RANK INTO STRETCH CRESCENT, T I LEFT INTO N2 AND PROCEED UNTIL REACHING	TURN LEFT INTO R69 PONGOLA TAXI RAI), CONTINUE ALONG R69, PASS LOUWSBURG, CONTINUE ALONG NK, AND RETURN.		
	RETURN JOURN					
12.6	2100M12207J810047699 - VRYHEID PLAZA TO PAULPIETTERSBURG.					
		PLAZA TAXI RANK INTO STRETCH CRESCENT R IT INTO PAULPIETTERSBURG TAXI RANK.	OAD, TURN LEFT IN	TO R69, TURN LEFT INTO P34/4, CONTINUE WITH THE SAME ROAD		
	RETURN.					
	TURN RIGHT IN	PLAZA TAXI RANK, INTO CHURCH STREET, TUR TO PAULPIETTERSBURG TAXI RANK AND RETUR IEY: SAME AS FORWARD JOURNEY.	n Right into emme Rn.	ET STREET, JOIN R33, CONTINUE WITH THE SAME ROAD AND		
12.7	2100M121004P1	0047700 - VRYHEID PLAZA TAXI RANK TO DUND	EE.			
		PLAZA TAXI RANK, TURN RIGHT INTO CHURCH RN RIGHT INTO DUNDEE TAXI RANK AND RETUR		ALONG CHURCH STREET, JOIN R34 BECOMING R33, INTO AND		
	RETURN JOURN	IEY: SAME AS FORWARD JOURNEY.				
12.8	2100M12100F51	0047694 - VRYHEID PLAZA TAXI RANK TO NEWCA	ASTLE.			
	FROM VRYHEID TAXI RANK INTO CHURCH STREET,INTO R33 TURN RIGHT AT BLOOD RIVER, PASS UTRCHT, THEN TURN LEFT INTO R23 THEI RIGHT AND JOINING ALLEN STREET, PROCEED INTO NEWCASTLE TAXI RANK AND RETURN.					
	RETURN JOURN	IEY: SAME AS FORWARD JOURNEY.				
L						

		transport Department: Transport Province of KwaZulu-Natal		GAZETTE LGKZNG28-2021-NOV REGION: ALL	
1)	Application Nur	nber: APP0134252	2)	Gazette Number: LGKZNG28-2021-NOV	
3)	ID NO. 2018/597	Applicant: □ SEHLASENYUKA INVESTMENTS ID NO. 2018/597062/07 Association: MTWALUME TAXI ASSOCIATION		Applicant Address: 20 PIGEON DRIVE YELLOWOOD PARK 4004	
5)	Existing Licenc ID NO. 6812085	e Holder: LA MAPHUMULO 319087	6)	Existing Licence Holder Address: 20 PIGEON DRIVE YELLOWOOD DURBAN	
				4004	
7)	Type of applica	tion: NORMAL TRANSFER	8)	Operating Licence Number: LGKZN1003001605	
9) 11)	Vehicle Type: M Region: UGU-O		10)	1 X 15 (SEATED) + 0 (STANDING)	
12.1	2206LS22067A1	0047684 - MTWALUME TO PORT SHEPSTONE			
	1.2 FROM MTWALUME TAXI RANK, ALONG OLD MAIN ROAD PORT SHEPSTONE AND HIBBERDENE TURN LEFT INTO HIBBERDENE SPAR TAXI RANK DROP AND PICK UP THEN TURN LEFT INTO PORT SHEPSTONE OLD MAIN ROAD ALONG RIGHT TURN INTO BAISLY STREET RIGHT TURN INTO CONNOR STREET ALONG LEFT TURN INTO REYNOLD STREET ALONG LEFT TURN INTO NELSON MANDELA AVENUE ALONG RIGHT TURN INTO PORT SHEPSTONE TAXI RANK. -OR- ALONG OLD MAIN ROAD, RIGHT TURN INTO ANGLICAN CHURCH ROAD ALONG LEFT TURN INTO NELSON MANDELA AVENUE ALONG RIGHT TURN INTO				
12.2	PORT SHEPSTO	DNE TAXI RANK OR ALONG MARBURGH ROAD INTO I 0047685 - MTWALUME TO UMZINTO	FACTORIES DRC	OP AND PICK BACK INTO PORT SHEPSTONETAXI RANK.	
12.3	FROM MTWALUME ALONG OLD MAIN ROAD UMZINTO RIGHT TURN INTO MTWALUME STATION NO.79,LEFT TURN INTO N2 FREEWAY LEFT TURN INTO IFAFA BEACH NO.84 DROP AND PICK UP BACK TO N2 FREEWAY ALONG LEFT TURN INTO PARK RYNIE UMZINTO 104 ALONG WEST OF PARK RYNIE TO UMZINTO, RIGHT TURN INTO UMZINTO ALONG LEFT TURN INTO UMZINTO TAXI RANK. -OR- FROM MTWALUME TAXI RANK LEFT TURN INTO UMZINTO OLD MAIN ROAD ALONG LEFT TURN INTO ESPERANZA MAIN ROAD TO UMZINTO ALONG RIGHT TURN INTO UMZINTO ALONG RIGHT TURN INTO UMZINTO MAIN ROAD ALONG RIGHT TURN INTO UMZINTO ALONG RIGHT TURN INTO DARK RYNIE OLD MAIN ROAD ALONG ROOT DE MAIN ROAD ALONG RIGHT TURN INTO SCOTTBURGH HOSPITAL RIGHT TURN INTO SCOTTBURGH TAXI RANK DROP OFF OR ALONG PENNINGTON DROP OFF RENISHAW STATION BACK TO UMZINTO TAXI RANK. RETURN JOURNEY ALONG MAIN ROAD UMZINTO LEFT TURN INTO PARK RYNIE ROAD RIGHT TURN INTO N2 FREEWAY ALONG LEFT TURN INTO IFAFA BEACH 84 DROP BACK INTO N2 FREEWAY LEFT TURN INTO PARK RYNIE ROAD RIGHT TURN INTO N2 FREEWAY ALONG LEFT TURN INTO IFAFA BEACH 84 DROP BACK INTO N2 FREEWAY LEFT TURN INTO MZUMBE RIGHT TURN ALONG MTWALUME 79 LEFT TURN INTO PORT SHEPSTONE OLD MAIN ROAD ALONG RIGHT TURN INTO MTWALUME TAXI RANK. -OR- RETURN FROM UMZINTO TAXI RANK ALONG MAIN ROAD RIGHT TURN INTO HIBBERDENE OLD MAIN ROAD ALONG RIGHT TURNS MTWALUME TAXI RANK. 22064C22063V00047687 - MTWALUME TO HIBBERDENE				
	INTO N2 FREEW	/AY ALONG LEFT TURN INTO HIBBERDENE SPAR TA	XI RANK.	AIN ROAD, RIGHT TURN INTO MTWALUME STATION 79 RIGHT TURN	
12.4	ALONG ISIPOFL STORE PICK AN TRIBAL AUTHOF -OR- ALONG KWAHL LEFT TURN INT RETURN JOURN	22064C22063U00047688 - 1.7 FROM MTWALUME TAXI RANK TO UMZUMBE ALONG ISIPOFU ROAD P73 ALONG LEFT TURN INTO PEAKSTONE D895, ALONG LEFT TURN MSWILILI D946, ALONG RETURN FROM KWAHLONGWA STORE PICK AND DROP BACK TO MORRISONS CLINIC TAXI RANK D949 LEFT TURN INTO ETSHENI D950 PICK AND DROP ALONG KWAHLONGWA TRIBAL AUTHORITY TO HIBBERDENE. -OR- ALONG KWAHLONGWA TRIBAL AUTHORITY ROAD RIGHT TURN INTO PORT SHEPSTONE OLD MAIN ROAD RIGHT TURN INTO BAISLY STREET ALONG LEFT TURN INTO CONNOR STREET ALONG RIGHT TURN TO REYNOLD STREET ALONG LEFT TURN TO PORT SHEPSTONE TAXI RANK. RETURN JOURNEY			
12.5		ROUTES AS ABOVE. ALL LOCAL ROUTES DROP AND 0049100 - MTWALUME TO PORT SHEPSTONE	D PICK UPS.		
12.0	FROM MTWALU RANK (DROP AN INTO REYNOLD OR ALONG MAIN RO RETURN JOURN ALONG MARBUI RETURN JOURN AND INTO ISIPC OR OR	ME TAXI RANK, ALONG ISIPOFU ROAD TO OLD MAIN ND PICK UP) LEFT INTO PORT SHEPSTONE OLD MAI STREET, LEFT INTO NELSON MANDELA AVENUE, R DAD, RIGHT INTO ANGLICAN CHURCH ROAD, LEFT II RGH ROAD INTO INDUSTRIAL AREA, DROP AND PICI NEY NMANDELA AVENUE RIGHT INTO REYNOLD STREET IFU OLD MAIN ROAD TO UMZUMBE MAGESTERIAL D DFU ROAD TO MABHELENI SHAYA MOYA TAXI RANK	N ROAD, TURN F GHT INTO PORT NTO NELSON MA (AND RETURN I , LEFT INTO ACK ISTRICT COURT , DROP AND PIC	ANDELA AVENUE, RIGHT INTO PORT SHEPSTONE TAXI RANK. INTO PORT SHEPSTONE TAXI RANK ALONG THE SAME ROUTE. KEN STREET LEFT INTO DURBAN OLD MAIN ROAD TO HIBBERDENE AT TURTON INTO MTWALUME TAXI RANK. IK UP, AND RETURN TO MTWALUME TAXI RANK.	
	FROM MTWALU BAISLY STREET ROUTE INTO RE	, LEFT INTO CONNOR STREET ALONG RIGHT INTO F	IORITY ROAD, RI REYNOLD STREE	IGHT INTO PORT SHEPSTONE OLD MAIN ROAD, RIGHT INTO ET INTO PORT SHEPSTONE TAXI RANK AND RETURN ALONG SAME	



transport Department: Transport

Province of KwaZulu-Natal

GAZETTE

LGKZNG28-2021-NOV

REGION: ALL

12.6 22064C22066V10049101 - MTWALUME TO UMZINTO

FROM MTWALUME TAXI RANK ALONG ISIPOFU OLD MAIN ROAD TO UMZINTO, RIGHT INTO MTWALUME STATION, NO 79, LEFT INTO N2 FREEWAY, LEFT INTO IFAFA BEACH, NO R84 (DROP AND PICK UP) AND RETURN TO N2 FREEWAY, ALONG N2, LEFT INTO PARK RYNIE AND PROCEED TO UMZINTO ALONG R104 WEST, RIGHT INTO UMZINTO AND PROCEED TO UMZINTO TAXI RANK. OR FROM MTWALUME TAXI RANK LEFT INTO AND ALONG UMZINTO OLD MAIN ROAD, LEFT INTO ESPERANZA MAIN ROAD TO UMZINTO, RIGHT INTO UMZINTO MAIN ROAD AND PROCEED RIGHT INTO UMZINTO TAXI RANK. OR

RIGHT INTO PARK RYNIE OLD MAIN ROAD AND PROCEED TO SCOTTBURGH HOSPITAL, RIGHT TURN INTO SCOTTBURGH TAXI RANK, DROP OFF, AND PROCEED ALONG THE SAME ROUTE TO UMZINTO.

RETURN JOURNEY: ALONG MAIN ROAD, R104 FROM UMZINTO, LEFT INTO PARK RYNIE ROAD RIGHT INTO N2 FREEWAY, LEFT INTO IFAFA BEACH, R84 DROP AND RETURN INTO N2 FREEWAY, LEFT INTO UMZUMBE RIGHT TURN ALONG MTWALUME WEST SIDE OF MTWALUME R79 LEFT INTO PORT SHESPTONE OLD MAIN ROAD ALONG ISIPOFU ROAD, RIGHT INTO MTWALUME TAXI RANK.

FROM UMZINTO TAXI RANK ALONG MAIN ROAD RIGHT TURN INTO HIBBERDENE OLD MAIN RIGHT INTO MTWALUME TAXI RANK.

	Departm Transpor			GAZETTE LGKZNG28-2021-NOV REGION: ALL	
1)	Application Number: APP01	33935	2)	Gazette Number: LGKZNG28-2021-NOV	
3)	Applicant: RM CELE ID NO. 7607275362080 Association: NOT AVAILABI	E	4)	Applicant Address: 56 FOX NKWANYANA CIRCLE LOTT 551 SECTION B UMLAZI 4066	
5)	Existing Licence Holder: J F ID NO. 6911165111081	IURDHAW	6)	Existing Licence Holder Address: P O BOX 4301 DURBAN KWAZULU NATAL 4000	
7)	Type of application: NORMA	L TRANSFER	8)	Operating Licence Number: LGKZN0405000199	
9)	Vehicle Type: OTHER		10)	1 X 6 (SEATED) + 0 (STANDING)	
11)	Region: ETHEKWENI AND ILEMBE				
12.1	KZPRERC2755919 - FROM 8 SMITH STREET, DURBAN SITUATED WITHIN THE MAGISTERIAL DISTRICT OF DURBAN TO POINS WITHIN A RADIUS OF 50 (FIFTY) KILOMETRES THEREFORE AND RETURN TO 8 8 SMITH STREET DURBAN. CASUAL TRIPS FROM POINTS WITHIN A RADIUS OF 50 (FIFTY) MKILOMETRES FROM 8 SMITH STREET DURBANTO POINT WITHIN THE PROVINCE OF KWAZULU NATAL AND RETURN TO THE POINT WITHIN A RADIUS OF 50 (FIFTY) KILOMETRES FROM SMITH STREET, DURBAN.				

	transport Department: Transport Province of KwaZulu-Natal		GAZETTE LGKZNG28-2021-NOV REGION: ALL		
1)	Application Number: APP0133713	2)	Gazette Number: LGKZNG28-2021-NOV		
3)	Applicant: S MBELE ID NO. 7203095432087 Association: NOT AVAILABLE	4)	Applicant Address: K515 KUNATHA ROAD KWAMASHU 4359		
5)	Existing Licence Holder: NOT APPLICABLE ID NO. NOT APPLICABLE	6)	Existing Licence Holder Address: NOT APPLICABLE		
7)	Type of application: NEW OPERATING LICENCE	8)	Operating Licence Number: NOTAVAILABLE		
9)	Vehicle Type: OTHER	10)	1 X 9 (SEATED) + 0 (STANDING)		
11)	Region: ETHEKWENI AND ILEMBE				
12.1	KZPRERC2846667 - SCHOLARS AND THEIR PERSONAL EFFECTS: K515 KUNATHA ROAD TO PARLOCK PRIMARY SCHOOL FROM K515 KUNATHA ROAD TURN RIGHT TO PHOTHWE ROAD I PICK UP, TURN RIGHT MVEMVE ROAD AND PICK AND TURN TO SEME ROAD TURN RIGHT TO NKANKANE ROAD I PICK UP AND TURN LEFT TO VUKUTHU ROAD LEFT TO THENDELE I PICK UP, TURN RIGHT TO NKWALI ROAD I PICK UP TURN LEFT TO PICK VUKUTHU ROAD TURN RIGHT TO MALANDELA ROAD AND STRAIGHT TO JOIN INANDA ROAD TO ROBOTS, I TURN RIGHT TO PARLOCK DRIVE THEN I TURN RIGHT CARDEN CRESCENT DRIVE AND TURN RIGHT AMLOCK DRIVE WHERE IS PARLOCK PRIMARY SCHOOL IS SITUATED.				

This gazette is also available free online at www.gpwonline.co.za

Printed by and obtainable from the Government Printer, Bosman Street, Private Bag X85, Pretoria, 0001. Contact Centre Tel: 012-748 6200. eMail: info.egazette@gpw.gov.za Publications: Tel: (012) 748 6053, 748 6061, 748 6065

This gazette is also available free online at www.gpwonline.co.za