

KwaZulu-Natal Province KwaZulu-Natal Provinsie

ISIFUNDAZWE SAKWAZULU-NATALI

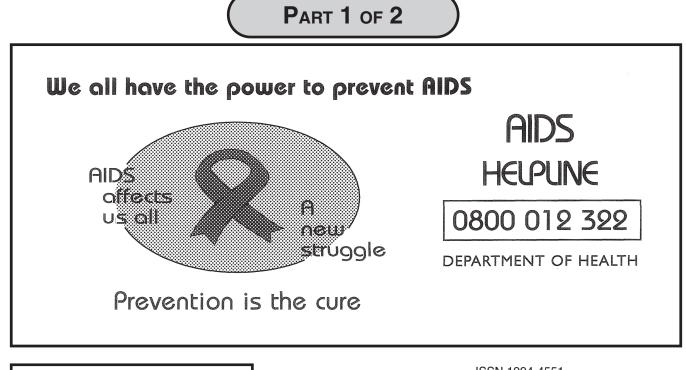
Provincial Gazette • Provinsiale Koerant • Igazethi Yesifundazwe

(Registered at the post office as a newspaper) • (As 'n nuusblad by die poskantoor geregistreer) (Irejistiwee njengephephandaba eposihhovisi)

Vol: 16

PIETERMARITZBURG 9 JUNE 2022 9 JUNIE 2022

No: 2412



N.B. The Government Printing Works will not be held responsible for the quality of "Hard Copies" or "Electronic Files" submitted for publication purposes



IMPORTANT NOTICE:

THE GOVERNMENT PRINTING WORKS WILL NOT BE HELD RESPONSIBLE FOR ANY ERRORS THAT MIGHT OCCUR DUE TO THE SUBMISSION OF INCOMPLETE / INCORRECT / ILLEGIBLE COPY.

NO FUTURE QUERIES WILL BE HANDLED IN CONNECTION WITH THE ABOVE.

Contents

	Ga	azette	Page
No.		No.	No.
	MUNICIPAL NOTICES • MUNISIPALE KENNISGEWINGS		
149	Local Government: Municipal Property Rates Act (6/2004): uPhongolo Local Municipality (KZN262): Resolution levying Property Rates for the financial year 1 July 2022 to 30 June 2023	2412	3
150	Local Government: Municipal Property Rates Act (6/2004): Richmond Local Municipality: Resolution on levying property rates in terms of section 14 of the Act for the Financial year 1 July 2022 to 30 June 2023	2412	5
151	Municipal Property Rates Act (6/2004): Umdoni Local Municipality: Resolution levying Property Rates for the Financial Year 1 July 2022 to 30 June 2023	2412	8
152	Local Government: Municipal Systems Act (32/2000): Umdoni Municipality Credit Control and Debt Collection By-Laws and Policy	2412	11
153	Local Government: Municipal Property Rates Act (6/2004): Resolution on levying Property Rates in terms of section 14 of the Act for a period 01 July 2022 to 30 June 2023	2412	12
154	Local Government: Municipal Property Rates Act (6/2004): Public notice calling for inspection of the Second Supplementary Valuation Roll and lodging of objections	2412	20
	PROVINCIAL NOTICES • PROVINSIALE KENNISGEWINGS		
245	Local Government: Municipal Property Rates Act (6/2004): Umngeni Municipality Property Rates By-Law	2412	21
246	Ugu District Municipality: Tariff of charges 2022/2023 with effect from 1 July 2022 (excluding VAT)	2412	51
247	Road Carrier Permit: KwaZulu-Natal	2412	67
248	Seashore Act, 1935: KwaZulu-Natal Department of Economic Development, Tourism and Environmental Affairs: Notice of application for a Seashore Lease for Fibre-Optic Sub-Marine Cable termination at		
	Amanzimtoti	2412	186
249	Local Government: Municipal Property Rates Act (6/2004): Ubuhlebezwe Municipality: General Rates and Refuse Tariffs (2022/2023) and Property Rates By-Laws 2022/2023	2412	187
250	National Road Traffic Act (93/1996): Department of Transport: Appointment of a New Registering Authority	2412	203
250	Nasionale Padverkeerswet (93/1996): Departement van Veroer: Aanstelling van Nuwe Registrasie-Owerheid	2412	204

No. 2412 3

MUNICIPAL NOTICES • MUNISIPALE KENNISGEWINGS

MUNICIPAL NOTICE 149 OF 2022

Public Notice No:

Date: 06 June 202

uPHONGOLO LOCAL MUNICIPALITY (KZN262)



MUNICIPAL NOTICE NO:

RESOLUTION LEVYING PROPERTY RATES FOR THE FINANCIAL YEAR 1 JULY 2022 TO 30 JUNE 2023

Notice is hereby given in terms of section 14(1) and (2) of the Local Government: Municipal Property Rates Act, 2004; that at its meeting of 31 May 2022, the Council resolved by way of council resolution number **uPLMF:116**, to levy the rates on property reflected in the schedule below with effect from 1 July 2022:

Category of Property	Rate ratio	Cent amount in the Rand rate determined for the relevant
		property category
Residential Property	1:1	0.017984 c/R
Business and Commercial Property	1:1.25	0.022480 c/R
Industrial Property	1:1.25	0.022480 c/R
Vacant Land	1:1.25	0.022480 c/R
Agricultural property	1:0.25	0.004496 c/R
Unauthorised Development	1:3	0.053951 c/R
Public Service Infrastructure Property	1:0.25	0.004496 c/R
(PSI)		
Public Benefit Organisation Property	1:0.25	0.004496 c/R
(PBO)		
Public Service Purposes	1:1.25	0.022480 c/R
Multiple use Properties	0	According to use
Place of Public Worship	0	Exempted
Protected Areas	0	Exempted
Municipal Owned Property	0	Exempted

EXEMPTIONS, REDUCTIONS AND REBATES

"In terms of section 15 of the Local Government: Municipal property Rates Act 2004 "

Residential Properties: For all residential properties, the municipality will not levy a rate on the first R60,000.00 of the property's market value. The R60,000.00 is inclusive of the R15 000 statutory impermissible rate as per section 17(1)(h) of the Municipal Property Rates Act.

Rates relief in respect of a category of owners of property are as follows: Indigent owners: 100% of rates levied on the property Child headed households: 100% of rates levied on the property Owners who are dependent on Pension or Social Grants for their livelihood: 100% of rates levied on the property Disabled owners: 100% of rates levied on the property

Full details of the Council resolution and rebates, reductions and exemptions specific to each category of owners of properties or owners of a specific category of properties as determined through criteria in the municipality's rates policy are available for inspection on the municipality's main offices, satellite offices, website (www.uphongolo.gov.za) and public libraries within the municipality's jurisdiction.

uPHONGOLO LOCAL MUNICIPALITY (KZN262)

Mr. MB Khali Acting Municipal Manager 61 Martin Street Pongola P.O. Box 191 Pongola 3170 Tel: (034) 413 – 1223 Fax: 034 413 1706

MUNICIPAL NOTICE 150 OF 2022



RICHMOND LOCAL MUNICIPALITY

RESOLUTION ON LEVYING PROPERTY RATES IN TERMS OF SECTION 14 OF THE LOCAL GOVERNMENT: MUNICIPAL PROPERTY RATES ACT, 2004. (ACT NO. 6 of 2004). FOR THE FINANCIAL YEAR 1 JULY 2022 TO 30 JUNE 2023

MUNICIPAL NOTICE NO: 6.1-31052022 of 2022

Date: 31 May 2022

Notice is hereby given in terms of section 14(1) and (2) of the Local Government: Municipal Property Rates Act, 2004; that the Council resolved on 31 May 2022 by way of council resolution number 6.1-31052022, to levy the rates on property reflected in the schedule below with effect from 1 July 2022.

Category of property	Cent amount in the Rand determined for	
	the relevant property category	
Residential Property	0.0083687 c/R	
Business, Commercial and industrial property	0.0168954 c/R	
Vacant Land	0.0254421 c/R	
Agricultural Property	0.0020922 c/R	
Public Service Purposes	0.0168954 c/R	
Public Service Infrastructure	0.0020922 c/R	
Public benefit organisation property	0.0020922 c/R	
Place of worship S17(I)	0.0020922 c/R	
Municipal	0.0020922 c/R	
Protected area S17 ('E)	0.0020922 c/R	
Communal Property	0.0020922 c/R	

municipality's office, website (www.richmond.gov.za) and public libraries within the municipality's jurisdiction.

General:

- Rates will be payable monthly in ten (10) equal instalments with the first instalment payable on 30 September 2022 and the last instalment payable on 30 June 2022.
- 2. The final date for payment of Annual rates will be 28 February 2023.
- 3. The date on which the determination of rates comes into operation is 1 July 2022.
- 4. Any arrear rates will be subject to legal action as per the municipality's Debt Collection and Credit Control Policy.
- 5. Any rates that are not paid on the due date will be subject to interest at the rate of 1.25% per month or part thereof.
- A collection fee of 10% will be raised on the amount outstanding as at 1 April 2023 for annual rates and 1 June 2023 for monthly rates.
- The date on which the notice was first displayed on the Municipal Notice Board is 1st June 2022.

AMENDMENTS TO TARRIFS 2022/2023 FINANCIAL YEAR

Notice is hereby given in terms of section 75A (3)(b) of the Local Government Municipal Systems Act (Act 32 of 2000), that the Richmond Municipal Council by resolution taken 31 May 2022 resolved to amend its tariffs in respect of the following:

- 1. Refuse Removal
- 2. Building Plan Fees
- 3. Cemetery Fees
- 4. Dogs
- 5. Drainage Plan Fees

No. 2412 7

- 6. Encroachments
- 7. Hire of Municipal Halls, Kitchen Equipment and Fittings
- 8. Library Fees
- 9. Sanitary Services
- 10. Town Planning Fees
- 11. Miscellaneous

The proposed amendments are available for inspection at the municipal offices during normal working hours and will be displayed on the municipal notice board at the municipal offices, library and halls.

The date at which this notice was first displayed on the municipal on the municipal notice board is 1st June 2022. The above tariffs are excluding Value Added Tax and will come into operation on 1st July 2022.

B E MSWANE MUNICIPAL MANAGER 57 SHEPSTONE STREET RICHMOND 3780

MUNICIPAL NOTICE 151 OF 2022



UMDONI LOCAL MUNICIPALITY RESOLUTION LEVYING PROPERTY RATES FOR THE FINANCIAL YEAR 1 JULY 2022 TO 30 JUNE 2023

Notice is hereby given in terms of section 14(1) and (2) of the Local Government: Municipal Property Rates Act, 2004; that at its meeting of **25 MAY 2022**, the Council resolved by way of council resolution number **SC.7.2 (25/MAY-22)** to levy the rates on property reflected in the schedule below with effect from **1 July 2022**.

Category of property	Rate ratio in relation to residential property	Cent amount in the Rand rate determined for the relevant property category
Residential property	1:1	0.01187
Business and commercial property	1: 1.34	0.01590
Industrial property	1: 1.34	0.01590
Public Service Purposes	1: 1.34	0.01590
Public service infrastructure property	1: 0.25	0.00298
Public benefit organisation property	1: 0.25	0.00298
Farms and Agriculture	1: 0.25	0.00298
Vacant Other	1: 2.50	0.02966

EXEMPTIONS, REDUCTIONS AND REBATES

Residential Properties: For all residential properties, the municipality will not levy a rate on the first **R75,000** of the property's market value. The **R75,000** is inclusive of the R15,000 statutory impermissible rate as per section 17(1)(h) of the Municipal Property Rates Act.

UMDONI LOCAL MUNICIPALITY - MUNICIPAL NOTICE NO. 53 OF 2022

Rebates in respect of a category of owners of property are as follows:

A rebate or reduction may be applied at the Council's discretion, dependent on budgetary affordability factors.

Indigent owners / Child headed households: Shall receive a rebate of R295,000 on the market value of their property. Shall be fully subsidised for refuse removal as well as receive 50 kWh Free Basic Electricity.

Pensioners/Disabled persons/Child-Headed Households: Shall receive a rebate of

R295,000 on the market value of their property.

Developers Rebate: The developer's incentive rebate shall be at a reducing rate, so as

to allow full rates to be phased in over a period of six years

Medium to High Density Rebate (Sectional Title and Share Blocks): Shall receive 4% on rates

Nature Reserves / Conservation Areas: Rates exemption over whole or portion of the property.

Public Benefit Organisations: The PBO tariff would comply with prescribed ratios; Limited to 25 % of residential randage.

Owners of properties affected by a disaster or other serious adverse social or economic conditions: The relief provided will be in the form of a reduction in the municipal valuation of the property in relation to a certificate issued for this purpose by the Municipal Valuer, effective from the date of the disaster.

Owners of Communal property as defined in the rates policy: Rebate provided in accordance with the Rates policy where applicable. A rebate as determined by Council at its annual budget.

Full details of the Council resolution and rebates, reductions and exemptions specific to each category of owners of properties or owners of a specific category of properties as determined through criteria in the municipality's rates policy are available for inspection on the municipality's offices, website (<u>www.umdoni.gov.za</u>) and public libraries within the municipality's jurisdiction.

UMDONI LOCAL MUNICIPALITY - MUNICIPAL NOTICE NO. 53 OF 2022

Mrs TC NDLELA MUNICIPAL MANAGER UMDONI MUNICIPALITY CNR BRAM FISCHER AND WILLIAMSON STREET SCOTTBURGH 4180

0399761202 / 0872865326 – Scottburgh Office (Admin) 0399761324 / 0872865327 – Renishaw Office (Buildings) 0399741156 – Umzinto Office (Housing) 0399741120/09 – Umzinto Test Centre

2

UMDONI LOCAL MUNICIPALITY - MUNICIPAL NOTICE NO. 53 OF 2022

MUNICIPAL NOTICE 152 OF 2022





THE J. E. W. E. L OF THE SOUTH COAST

PUBLIC NOTICE

MUNICIPAL NOTICE NO: 49 / 2022

UMDONI MUNICIPALITY CREDIT CONTROL AND DEBT COLLECTION BY LAWS AND POLICY

NOTICE IS HEREBY GIVEN THAT IN TERMS OF SECTION 96(b) and section 98(1) of the Local Government: Municipal Systems Act No. 32, 2000 that the Umdoni Municipality Credit Control and Debt Collection By-Laws and Policy is being gazetted in accordance with legislation. COUNCIL, ON 25 MAY 2022, HAS ADOPTED THE MUNICIPAL CREDIT CONTROL AND DEBT COLLECTION POLICY AND BY-LAWS (EFFECTIVE 1 JULY 2022 TO 30 JUNE 2023).

MRS TC NDLELA MUNICIPAL MANAGER Umdoni Municipality P O Box 19 Scottburgh 4180

MUNICIPAL NOTICE 153 OF 2022



RESOLUTION ON LEVYING PROPERTY RATES IN TERMS OF SECTION 14 OF THE LOCAL GOVERNMENT: MUNICIPAL PROPERTY RATES ACT, 2004. (ACT NO. 6 of 2004) FOR PERIOD 01 JULY 2022 TO 30 JUNE 2023

Notice is hereby given in terms of section 14(1) and (2) of the Local Government: Municipal Property Rates Act, 2004; that the Council resolved by way of council resolution number UMHC123 of 2021/2022 to levy the rates on property reflected in the schedule below effective from 1 July 2022.

Category of property	Cent amount in the Rand determined for the	
	relevant property category	
1.1.1.4 A surjective Descents	0.001005 Orachia a Danid	
1.1.1 Agricultural Property	0.001925 Cent in a Rand	
1.1.2 Vacant Land	0.001925 Cent in a Rand	
1.1.3 Residential Property	0.007700 Cent in a Rand	
1.1.4 Business and Commercial Properties	0.008700 Cent in a Rand	
1.1.5 Industrial Properties	0.008700 Cent in a Rand	
1.1.6 Public Service Purposes	0.015400 Cent in a Rand	
1.1.7 Public Service Infrastructure Property	0.001925 Cent in a Rand	
1.1.8 Protected Areas	Exempted	
1.1.9 Public Benefit Organisations (PBO)	Exempted	
1.1.10 Place of worship	Exempted	

Full details of the Council resolution and rebates, reductions and exclusions (where applicable) specific to each category of owners of properties or owners of a specific category of properties as determined through criteria in the municipality's rates policy are available for inspection on the municipality's offices and website (www.mhlabuyalingana.gov.za)

Name and Surname: Mrs NP Gamede Designation: Municipal Manager Business Address: Private Bag x 901, Kwangwanase, 3974 Telephone Number: 035 592 0680



FINAL MUNICIPAL TARIFFS 2022/2023

Notice is hereby given in terms of Municipal Property Rates Act and Regulations no 6 of 2004 and amended act of 2014 and relevant regulations governing the municipalities, Umhlabuyalingana Local municipality has adopted final municipal tariffs on the 27 May 2022 Resolution no: UMHC 123 OF 2021/2022

1.1 Municipal Property Rates

1.1.1 Agricultural Property	0.001925 Cent in a Rand
1.1.2 Vacant Land	0.001925 Cent in a Rand
1.1.3 Residential Property	0.007700 Cent in a Rand
1.1.4 Business and Commercial Properties	0.008700 Cent in a Rand
1.1.5 Industrial Properties	0.008700 Cent in a Rand
1.1.6 Public Service Purposes	0.015400 Cent in a Rand
1.1.7 Public Service Infrastructure Property	0.001925 Cent in a Rand
1.1.8 Formal Protected Areas	Exempted
1.1.9 Public Benefit Organisations (PBO)	Exempted
1.1.10 Place of Worship	Exempted
1.1.101Rates Clearance	R250.00

1.2 Tender documents

4.2.4. Tandar dagumenta	DC50.00 wet in al
1.2.1 Tender documents	R650.00 vat incl

Refuse Removal Tariffs:

Cost of collection depends on the number of bins or skips bins allocated per site. Collections thus far is deemed to be once a week.

1. Business Refuse:	Price	Monthly (4 x collection)
(i)Where refuse is accumulated for collection in approved receptacles:		<u> </u>
-per bin/drum	R59.50 each	R238.00
-per 2.5 skip bin	R657.40 each	R2 629.60
2. Schools, benevolent societies and institutions:		
(i) Per bin/drum	R 41.80 each	R167.20
(ii) per 2.5 skip bin	R358.60 each	R1 434.40
3. Garden, Hospitals or other bulky refuse from other than trade and manufacturing premises:		•

- Per bin/drum	R59.50	R238.00
	each	
- per 2.5 skip bin	R717.20	R2 868.80
	each	
4. Domestic refuse (for an amount of services deemed necessary by the		
Council) in all areas		
(i) Per dwelling house per month or part thereof	R179.30	R179.30
(ii) Per complex (regardless of number of units) per month or part thereof	R358.60	R358.60
5. Clients collecting refuse with their own vehicles		1
(ii) Per load of tone/s or part thereof	R239 per	R239.00
	load	

Facilities Tariffs

ITEM	TARIFFS	
Halls Ordinary community hall (500sqm) 500seater Medium multi-purpose community hall (1500sqm) 1800seater 	 R500 + R500 refundable = R1000 R1500 + R500 refundable = R2000 R2000 + R500 refundable = R2500 	
- Large multi-purpose community hall (1500sqm) 2500seater Stadium/Sport-fields		
 Ordinary sport field Medium sport field Stadium 	 R300 + R200 refundable = R500 R500 + R200 refundable = R700 R1000 + R200 refundable = R1200 	

Traffic Department Tariffs

Umhlabuyalingana Municipality will adopt tariffs as gazetted by KZN Department of transport

Library Tariffs

Name		VAT
1.	Copies :black and white	R0.50
	Copies: color	R1.00
2.	Printing: Leaners: black and white	R1.00
	Adult's	R2.00
	Printing: Color(Learners	R2.00
	Printing: Color (Adult	R3.00
3.	Laminating	R6.00
4.	Overdue items	R1.00 per book per week: fines are determined by the system
5.	Lost membership: Juveniles	R5.00
	Adults	R10.00
6.	Bookings- NGO'S	R250.00
7.	Loss of books	It's based on the price of a book and it's deposited on DAC account.

Disaster Tariffs

FIRE SERV	/ICES	Excluding VAT	Including VAT
Attendance	at fire in residential /non -profit premises	No charge	No charge
Attendance	at fire in commercial or industrial premises	R1000.00	R1150.00
Attendance	at private vehicle	R400.00	R445.00
Attendance	at good vehicle or other transportation	R1000.00	R1150.00
Attendance	at grass ,bush or rubbish	No charge	No charge
	at any grass, bush ,garden refuse or rubbish fire caused by malicious sion ,negligence or disregard of any law	R1000.00	R1150.00
	at any malicious false call caused by any malicious act or omission or disregard of any law.	R2000.00	R2300.00
Event mana	agement safety services /monitoring	R200.00 pp hour	R230,00 per person/per hour

LIST OF LED TARRIFS

PROGRAMME	PROJECT	VALUE	PERIOD
Informal trading			Every month for a one year renewable contract
Informal trading	Informal Trading permit	R100,00	Once a year, renewable
Informal trading	Special permit	R230,00 R350,00	One to three days Once month
Business licensing	Business trading license	R230,00	Once on registration
Business licensing	Penalty for Late business license renewal	R50,00	Every month after expiry date of license
DESCRIPTION OF OFFENCE		·	CHARGE FEES
Trading without license	R1000.00		
Hawking meal without license			R1000.00
Trading contrary to terms and	conditions of license		R1000.00
	quest by an authorized officer or inspector		R1000.00
Fail to comply with a condition	R1000.00		
Wilfully disturb the proceedings obstruct a licensing authority a exercise of his power	R1000.00		
Knowingly furnishes false or m misleading	R1000.00		
Threatens or wilfully hinders or demand made by him	R1000.00		
Wilfully provide false or mislear of its members	al committee or any	R1000.00	

	TOWN PLANNING PROPOSED APPLICATION TARIFFS	Proposed Tariff Excl Vat	Proposed Tariff incl Vat
1	CATEGORY 1 APPLICATIONS (MPT)		
1.1	Consideration for approval of subdivisions/consolidations	R2020.00	R2100.00
1.2	Township establishment: 0 – 20 erven Plus tariff per erf in addition to the first 20	R2020.00	R2100.00
	erven.		R52.50 PER
		R50.50 PER	ERF
		ERF	
1.3	Rezoning Applications	R2020	R2100.00
1.4	Special Consent	R2020.00	R2100.00
1.5	Removal of Restrictive Conditions of Title	R2020.00	R2100.00
1.6	Amendment or cancellation in whole or in part of a general plan.	R2020.00	R2100.00
1.7	Permanent Closure of Public Streets / Open Spaces – Administration Fee	R2020.00	R2100.00
1.8	Any consent or approval required in terms of a condition of title, a condition of	R2020.00	R2100.00
	establishment of a township or condition of an existing scheme or land use		
-	scheme.		
2	CATEGORY 2 APPLICATIONS (AUTHORISED OFFICIAL)	R2020.00	R2100.00
2.1	Processing of Building Plans in terms of the NBR and Town Planning Clauses	R2020.00	R2100.00
2.2	Application for relaxation of building line in terms of Town Planning Clauses	R2020.00	R2100.00
2.3	Zoning certificate	R2020.00	R2100.00
2.4	Special Consent	R2020.00	R2100.00
2.5	Removal of Restrictive Conditions of Title	R2020.00	R2100.00
2.6 2.7	Amendment or cancellation in whole or in part of a general plan. Encroachments – Administration Fee	R2020.00 R2020.00	R2100.00 R2100.00
2.1	(excluding costs for any building line relaxation applications, possible leases, amendment of Title Deeds or fines)	R2020.00	N2 100.00
2.8	Temporary Closure of Public Streets / Open Spaces – Administration Fee	R2020.00	R2100.00
2.9	Administration of SPLUMA Applications:	112020.000	R2100.00
2.10	Land Development Applications / Development outside of scheme areas	R2020.00	R2100.00
2.11	Town Planning Applications – Advertisement Costs (if applicable)	R2020.00	R2100.00
3	OTHER TARIFFS AS PER SPECIFIC NEED (EXAMPLES: AUTHORISED OFFICIAL)		
3.1	Fines – as per SPLUMA Regulations		
3.2	Government Gazette notices (only in case where LM will publish)	R3030.00	R3150.00
3.3	Hard copy of SDF	R1515.00	R1575.00
3.4	Hard copy of Land Use Regulations	R303.00	R315.00
3.5	Customized product compilation fee (DVD / CD of e.g. SDF / LUS)	R202.00	R210.00
3.6	Extension of approval timeframes	R303.00	R315.00
3.7	Outdoor Advertising Bill boards	R3535.00	R3675.00
3.8	Temporary advertising signs: Banners for advertising functions or events	R30.30 per	R31.30 per
		24Hours	24Hours
3.9	Posters/advertisements referring to political meetings on self-provided holders/	R30.30 per	R31.30 per
	fixed to lamp posts	24Hours	24Hours
3.10	Erection of self-manufactured direction signs or advertisement boards	R 404.00 per	R420.00 per
		annum	annum

RATES BY-LAWS

Final 2022-2023 MAY 27, 2022

Council Resolution number: UMHC 123 of 2021/2022

Table of Contents

PREAMBLE	
1. DEFINITIONS	
2. OBJECTS	
3. ADOPTION AND IMPLEMENTATION OF RATES POLICY	
4. CONTENTS OF A RATE POLICY	
5. ENFORCEMENT OF THE RATES POLICY	
6. SHORT TITLE AND COMMENCEMENT	,

MUNICIPAL PROPERTY RATES BY-LAW

PREAMBLE

WHEREAS section 229(1) of the Constitution requires a municipality to impose rates on property and surcharges on fees for the services provided by or on behalf of the municipality.

AND WHEREAS Section 229(2) regulates the power of a municipality to impose rates on property, surcharges on fees for services provided by or on behalf of the municipality, or other taxes, levies or duties

AND WHEREAS section 13 of the Municipal Systems Act read with section 162 of the Constitution require a municipality to promulgate municipal bylaws by publishing them in the gazette of the relevant province.

AND WHEREAS section 6 of the Local Government: Municipal Property Rates Act, 2004 requires a municipality to adopt by-laws to give effect to the implementation of its property rates policy; the by-laws may differentiate between the different categories of properties and different categories of owners of properties liable for the payment of rates;

NOW THEREFORE BE IT ENACTED by the Council of the Umhlabuyalingana local Municipality, as follows:

1. DEFINITIONS

In this by-law, any word or expression to which a meaning has been assigned in the Local Government: Municipal Property Rates Act, 2004 (Act No. 6 of 2004), shall bear the same meaning unless the context indicates otherwise.

'Municipality' means Umhlabuyalingana Local Municipality

'Property Rates Act' means the Local Government: Municipal Property Rates Act, 2004 (Act No 6 of 2004);

'Rates Policy' means the policy on the levying of rates on ratable properties of the Umhlabuyalingana Local Municipality contemplated in chapter 2 of the Municipal Property Rates Act.

2. OBJECTS

The object of this by-law is to give effect to the implementation of the Rates Policy as contemplated in section 6 of the Municipal Property Rates Act.

3. ADOPTION AND IMPLEMENTATION OF RATES POLICY

- 3.1. The Municipality shall adopt and implement its Rates Policy consistent with the Municipal Property Rates Act on the levying of rates on ratable property within the jurisdiction of the municipality; and
- **3.2.** The Municipality shall not be entitled to levy rates other than in terms of its Rates Policy.

4. CONTENTS OF A RATE POLICY

The Rates Policy shall, inter alia:

- 4.1. Apply to all rates levied by the Municipality pursuant to the adoption of its Annual Budget;
- 4.2. Comply with the requirements for:
 - 4.2.1. The adoption and contents of a rates policy specified in section 3 of the Act;
 - 4.2.2. The process of community participation specified in section 4 of the Act; and
 - 4.2.3. The annual review of a Rates Policy specified in section 5 of the Act.
- 4.3. Provide for principles, criteria and implementation measures that are consistent with the Municipal Property Rates Act for the levying of rates which the Council may adopt; and
- 4.4. Provide for enforcement mechanisms that are consistent with the Municipal Property Rates Act and the Local Government: Municipal Systems Act, 2000 (Act No. 32 of 2000).

5. ENFORCEMENT OF THE RATES POLICY

The Municipality's Rates Policy shall be enforced through the Credit Control and Debt Collection Policy and any further enforcement mechanisms stipulated in the Act and the Municipality's Rates Policy.

6. SHORT TITLE AND COMMENCEMENT

This By-law is called the Municipal Property Rates By-law

MUNICIPAL NOTICE 154 OF 2022



PUBLIC NOTICE CALLING FOR INSPECTION OF THE SECOND SUPPLEMENTARY VALUATION ROLL AND LODGING OF OBJECTIONS

Notice is hereby given in terms of Section 49 (1)(a)(i) read together with section 78(2) of the Local Government: Municipality Property Rates Act, 2004 (Act no. 6 of 2004), hereinafter referred to as the "Act", that the second Supplementary Valuation Roll for the financial years 1 July 2022 to 30 June 2025 is open for public inspection at the municipal offices at 163 Zebra Street, Hluhluwe and Lot 808 off Masson Street, Hlabisa also available in all six Tribal Courts from 01 May 2022 to 31 May 2022 In addition, the valuation roll is available at website www.big5hlabisa.gov.za

An invitation is hereby made in terms of section 49 (1)(a)(ii) read together with section 78(2) of the Act that any owner of the property or other person who desires should lodge an objection with the municipal manager in respect of any matter reflected in, or omitted from, the valuation roll within the above-mentioned period.

Attention is specifically drawn to the fact that in terms of section 50(2) of the Act an objection must be in relation to a specific individual property and not against the valuation roll as such. The form for the lodging of an objection is obtainable at the following address 163 Zebra Street, Hluhluwe and Lot 808 off Masson Street, Hlabisa or website <u>www.big5hlabisa.gov.za</u>.

The completed forms must be returned to the following address 63 Zebra Street, Hluhluwe or Lot 808 off Masson Street, Hlabisa.

For enquiries please telephone 035 838 7200 / 072 905 0485 or email mpphakathi@big5hlabisa.gov.za.

Dr. VJ Mthembu Municipal Manager

PROVINCIAL NOTICES • PROVINSIALE KENNISGEWINGS

PROVINCIAL NOTICE 245 OF 2022



UMNGENI MUNICIPALITY PROPERTY RATES BY-LAW

(uMngeni Local municipality), hereby, in terms of section 6 of the Local Government: Municipal Property Rates Act, 2004, has by way of **C**...... adopted the Municipality's Property Rates By-law set out hereunder.

PREAMBLE

WHEREAS section 229(1) of the Constitution requires a municipality to impose rates on property and surcharges on fees for the services provided by or on behalf of the municipality.

AND WHEREAS section 13 of the Municipal Systems Act read with section 162 of the Constitution require a municipality to promulgate municipal by-laws by publishing them in the gazette of the relevant province.

AND WHEREAS section 6 of the Local Government: Municipal Property Rates Act, 2004 requires a municipality to adopt by-laws to give effect to the implementation of its property rates policy; the bylaws may differentiate between the different categories of properties and different categories of owners of properties liable for the payment of rates;

NOW THEREFORE BE IT ENACTED by the Council of the uMngeni Local Municipality, as follows:

1. DEFINITIONS

In this by-law, any word or expression to which a meaning has been assigned in the Local Government: Municipal Property Rates Act, 2004 (Act No. 6 of 2004), shall bear the same meaning unless the context indicates otherwise.

'Municipality' means (uMngeni Local Municipality);

'Property Rates Act' means the Local Government: Municipal Property Rates Act, 2004 (Act No 6 of 2004);

'Rates Policy' means the policy on the levying of rates on ratable properties of the (uMngeni Local Municipality), contemplated in chapter 2 of the Municipal Property Rates Act.

2. OBJECTS

The object of this by-law is to give effect to the implementation of the Rates Policy as contemplated in section 6 of the Municipal Property Rates Act.

3. ADOPTION AND IMPLEMENTATION OF RATES POLICY

- 3.1. The Municipality shall adopt and implement its Rates Policy consistent with the Municipal Property Rates Act on the levying of rates on ratable property within the jurisdiction of the municipality; and
- **3.2.** The Municipality shall not be entitled to levy rates other than in terms of its Rates Policy.

4. CONTENTS OF A RATE POLICY

The Rates Policy shall, inter alia:

- 4.1. Apply to all rates levied by the Municipality pursuant to the adoption of its Annual Budget;
- 4.2. Comply with the requirements for:
 - 4.2.1. The adoption and contents of a rates policy specified in section 3 of the Act;
 - 4.2.2. The process of community participation specified in section 4 of the Act; and
 - 4.2.3. The annual review of a Rates Policy specified in section 5 of the Act.
- 4.3. Provide for principles, criteria and implementation measures that are consistent with the Municipal Property Rates Act for the levying of rates which the Council may adopt; and
- 4.4. Provide for enforcement mechanisms that are consistent with the Municipal Property Rates Act and the Local Government: Municipal Systems Act, 2000 (Act No. 32 of 2000).

5. ENFORCEMENT OF THE RATES POLICY

The Municipality's Rates Policy shall be enforced through the Credit Control and Debt Collection Policy and any further enforcement mechanisms stipulated in the Act and the Municipality's Rates Policy.

6. SHORT TITLE AND COMMENCEMENT

This By-law is called the Municipal Property Rates By-law, and takes effect on 1 July 2022.



RESOLUTION ON LEVYING PROPERTY RATES IN TERMS OF SECTION 14 OF THE LOCAL GOVERNMENT: MUNICIPAL PROPERTY RATES ACT, 2004. (ACT NO. 6 of 2004).

MUNICIPAL NOTICE NO: 12 OF 2022 UMNGENI LOCAL MUNICIPALITY

RESOLUTION LEVYING PROPERTY RATES FOR THE FINANCIAL YEAR 1 JULY 2022 TO 30 JUNE 2023

Notice is hereby given in terms of sections 14(1) and (2) of the Local Government: Municipal Property Rates Act, 2004; that the Council resolved by way of council resolution taken on 31 May 2022, to levy the rates on property reflected in the schedule below with effect from 1 July 2022.

uMn	geni Local Mu	nicipality - Use C	odes for 2022	/2022			
ŭivii	Current Rate	incipality - Use C	Revised Rate	2025			
Discription	Randage	Increment in Rate	Randage 2022/23				
Discription	1,71%	-25%	1,283%				
Capital Exemption	R 130 000.00		0.01283				
Capital Exemption	K 130 000,00	K 0,08	0,01283				
PROPERTY CATEGORIES	Rating Use Code	Capital Exemption	Primary Rebate	Additonal Discount	Rate Randage/Tariff 2022/23 (Cents in R1-00)	Net Rate/Tariff 2022/23	Ratio to Residential
Category 1: Residential							
Rating Use Code							
Urban	A01	R 130 000,00	30%	2,5%	0,01283	0,00875	1,000
Rural	A02	R 130 000,00	30%	20%	0,01283	0,00718	0,821
Retirement Estates	A03	R 130 000,00	30%	20%	0,01283	0,00718	0,821
Old Age Homes	A04	R 130 000,00	30%	20%	0,01283	0,00718	0,821
Communal Property	A05	R 130 000,00	50%	0%	0,01283	0,00641	0,733
Category 2: Business & Commercial							
Rating Use Code							
Urban	B1	R -	20%		0,01283	0,01026	1,1722
Rural	B2	R -	30%		0,01283	0,00898	1,0256
Urban Tourism & Hospitality - Hotels, Lodges, Guest Houses, B & B's	B3	R -	20%		0,01283	0,01026	1,1722
Rural Tourism & Hospitality - Hotels, Lodges, Guest Houses,							1,1/22
B & B's	B4	R -	40%		0,01283	0,00770	0,8791
Category 3: Vacant Land							0,8791
Rating Use Code							
Bulk Development Land - Urban	V01	R -	25%	0%	0.01283	0,00962	1,099
Bulk Development Land - Rural	V01	R -	25%	0%	0.01283		1,099
Vacant Land - Residential - Urban	V02	R -	0%	0%	0,01283		1,465
Vacant Land - Residential - Rural	V04	R -	20%	0%	0.01283	0.01026	1,172
Vacant Land - Business	V04	R -	10%	0%	0,01283	0,01020	1,319
Vacant land - Industrial	V07	R -	10%	0%	0,01283	0,01154	1,319
Vacant Land - Other V07 - V09				270	0,01200	2,01101	

Category 4: Industrial							
Rating Use Code							
Urban	C01		10%	0%	0,01283	0,0115	1,3187
Rural	C02		10%	0%	0,01283	0,0115	1,3187
Category 5: Mining	M01		10%	0%	0,01283	0,0115	1,3187
Category 6: Agriculture	G01		82,5%	0%	0,01283	0,0022	0,2564
Category 7: Public Benefit Organisations	L01		82,5%	0%	0,01283	0,0022	0,2564
Category 8: Protected Areas	H01		100%	0%	0,01283	0,0000	0,0000
Category 9: Places of Worship	F01		100%	0%	0,01283	0,0000	0,0000
Category 10: Public Service Infrastructure (PSI)	101		100%	0%	0,01283	0,0000	0,0000
Category 11: Public Service Purpose Properties	E01		82,5%	0%	0,01283	0,0022	0,2564
Category 12: Municipal Properties	K01		100%	0%	0,01283	0,0000	0,0000
Category 13: Multi-Purpose - two or more land uses - refer categories					0,01283		0,0000

Full details of the Council resolution and rebates, reductions and exclusions specific to each category of owners of properties or owners of a specific category of properties as determined through criteria in the municipality's rates policy are available for inspection on the municipality's offices, website (<u>www.umngeni.gov.za</u>) and all public libraries.

NAME: MR. M. HLOBA ACTING MUNICIPAL MANAGER CNR OF DICK AND SOMMER STREET, HOWICK, 3290 TEL: 033 239 9200



MUNICIPAL NOTICE NO.13/2022

FINAL TARIFFS: 2022 / 2023 FINANCIAL YEAR

Notice is hereby given in terms of Section 75A (3) (b) of the Local Government: Municipal Systems Act (Act 32 of 2000), that uMngeni Municipal Council by Resolution taken on the 31 May 2022 resolved to amend the following tariffs as indicated:

1.	Refus	<u>se Removal Lariffs</u>	
	(a)	Domestic Consumers	

. - ...

- -

(a)	Domestic Consumers	Free up to total market value per property of R120 000.
		Consumers/Ratepayers with property values in excess of R120 000 will have a monthly charge of R81.99
(b)	Commercial Consumers	R153.09 per 120ℓ bin per month
		(One collection per week)
(c)	Government Institutions	R136.09 per bin 120l per month
		(One collection per week)

- (d) Sectional title complexes that collect and transport domestic refuse to the landfill site for disposal must make application in writing to the Municipal Manager in order to qualify for reduced refuse removal tariffs subject to all necessary criteria being met.
- (e) All businesses and owners of properties that are affected by COVID_19 should come forward and fill an application form to be granted an additional rebate of 20% this rebate reprieve shall only be for one month i.e.;
 - (i) The account of the customer must be fully paid.
 - (ii) The Municipality will reverse the interest only if the account of the customer is up to date or owes zero amount on the rates.

The above tariff excludes Vat.

2. <u>Electricity Tariffs</u>

1. Domestic High: Prepaid

Tariff Blocks	Current	Proposed
	c/kWh	c/kWh
Block 1 – (0-50 kWh)	125.843	135.243

Block 2 – (51-350kWh)	161.801	173.888
Block 3 - (351-600kWh)	218.592	235.306
Block 4 – (>600 kWh)	257.976	277.247

2. Domestic Low indigent: Prepaid

Tariff Blocks	Current	Proposed
	c/kWh	c/kWh
BLOCK 1 – (0-50 kWh)	125.843	135.243
Block 2 – (51-350kWh)	161.801	173.888
Block 3-(351-600kWh)	218.592	235.306

Any domestic consumer in excess of 60 amps will attract the charge of R45,77 per amp per month

These tariffs are applicable in respect of all accounts rendered from 1 July 2021 irrespective of when meter readings were taken

3. Domestic High: Conventional 60A

Tariff Blocks	Current	Proposed
	c/kWh	c/kWh
Block 1 – (0 - 50 kWh)	125.946	135.354
Block 2 – (51 – 350 kWh)	157.882	169.676
Block 3 – (351-600 kWh)	214.879	230.930
Block 4 – (> 600 kWh)	259.546	278.934
Basic Charge	198.688	213.530

4. Domestic High: Conventional Single Phase 80A

Tariff Blocks	Current	Proposed
	c/kWh	c/kWh
Block 1 – (0 - 50 kWh)	125.843	135.243
Block 2 – (51 – 350 kWh)	161.801	169.676
Block 3 – (351 -600 kWh)	227.708	230.930
Block 4 – (> 600 kWh)	268.152	278.934
Basic Charge	242.702	260.832

5. Domestic High: Conventional Three Phase 80A

Tariff Blocks	Current	Proposed
	c/kWh	c/kWh
Block 1 – (0 - 50 kWh)	125.843	135.243
Block 2 – (51 – 350 kWh)	161.801	169.676
Block 3 – (351 -600 kWh)	227.708	230.930
Block 4 – (> 600 kWh)	268.152	278.934
Basic Charge	482.458	518.498

COMMERCIAL TARIFFS

1. Commercial Prepaid

Tariff Charge	Current	PROPOSED
	c/kWh	c/kWh
Energy	269.665	289.801

2. Commercial Conventional: Business & General (Single Phase)

Tariff Charge	Current	PROPOSED
	c/kWh	c/kWh
Energy	216.071	232.212
Basic Charge	476.935	512.562

3. Commercial Conventional: Business & General (Three Phase)

Tariff Charge	Current	PROPOSED
	c/kWh	c/kWh
Energy	216.071	232.212
Basic Charge	36.818 per amp	

4. Industrial Low (Large Power Users)

Seasonal Industrial Low	Current	Proposed
(kVA > 100)	R/month	R/month
Basic Charge	2752.521	2958.134

Demand Charge Low Season

Tariff Charge	Current	Proposed
	R/kVA/month	R/kVA/month
Notified demand	185.785	199.663
Actual Demand	18.025	19.371

Demand Charge High Season

Tariff Charge	Current	Proposed
	R/kVA/month	R/kVA/month
Notified demand	246.621	265.043
Actual Demand	19.549	21.009

Energy Charge

Tariff Charge	Current	Proposed
	c/kWh	c/kWh
Low Season	138.998	139,01
High Season	180.284	193.751

5. Industrial High (Large Power Users)

Seasonal Industrial High 11 KV	Current	Proposed
(kVA > 100)	R/month	R/month
Basic Charge	2669.947	2869.392

Demand Charge Low Season

Tariff Charge	Current	Proposed
	R/kVA/month	R/kVA/month
Notified demand	180.216	193.678
Actual Demand	17.486	18.792

Demand Charge High Season

Tariff Charge	Current	Proposed
	R/kVA/month	R/kVA/month
Notified demand	239.218	257.088
Actual Demand	18.953	20.369

Energy Charge

Tariff Charge	Current	Proposed
	c/kWh	c/kWh
Low Season	134.827	144.899
High Season	174.887	187.951

The above electricity tariffs are not yet approved by NERSA

3. <u>Deposits</u>

(a) Domestic Consumers:

Electricity R 2 367.21

(b) All Other Consumers:

Electricity: Minimum deposit of R 8 356.08 but will be

Based on 2 months consumption.

- (c) The municipality doesn't accept Bank Guarantee Cheque's but only accept cash or cheque deposited to municipal bank account.
- (d) The Average of three month consumptions will apply to all (LPU) Customers

4. Final Meter Reading Fees

- (a) Domestic Consumers: R135.76 per reading on request
- (b) All Other Consumers : R 263.79 per reading

5. <u>Testing of Meters</u>

- (a) Domestic meters: R1868.79 per meter
- (b) Commercial meters: R 2936.66 per meter

The above tariff excludes Vat.

ELECTRICITY - STANDARD CONNECTIONS

Electricity:	(Conventional & Prepaid)	R9414.93 per connection.
Electricity:	(Conversion to Pre-paid)	R 980.40 per connection
Electricity:	(Conventional & Prepaid)	R 3200.00 to R3600.00 per connection
(The standard	conversion tariff applies to indigent applicants or	ly and the application must
Be made for a 20 amp circuit breaker or lower)		
Domestic Circ	uit Breaker upgrades	R1809.98 per change
Any other Circuit Breaker upgrades are at cost plus 10 %		

ELECTRICITY - OTHER CONNECTIONS

All other electricity connections, beyond the above standard connection are at cost + 20%. Conversion from conventional to prepaid above 20 amps is at cost + 20%. All new electricity, water and sewerage connections are made to the boundary of the property and not the dwelling, depending on the technical considerations. **The above tariff excludes Vat.**

8. Disconnection/Reconnection and Tamper Fees

The above tariff excludes Vat.	
3 rd Offence	Prosecution.
2 nd Offence	R5279.13
1 st Offence	R3770.79
Electricity:	
Electricity: Disconnection/Reconnection fee	R 583.39

9. Library Membership Fees

Adults	R147.08 per annum
Children (under 18)	R92.72 per annum
The above tariff excludes Vat.	

10. Clearance Certificates and Property Valuation Certificates & Objections

(a) Issuing of Clearance Certificates Manual R628.28 per certificate.

Issuing of Clearance Certificates Electronic R 457.33 per certificate

- (a) Issuing of Property Valuation Certificates R 160.07 per certificate
- (c) Lodging of Objections: R371.62 per objection for Residential and Non-Residential Properties

R743.25 per objection for Agricultural Properties

Refundable if the objection is upheld

(d) Lodging of Appeals: R973.67 per appeal for all properties. Refundable is the appeal is upheld by the Valuations Appeals Board

The above tariff excludes Vat.

11. Building Plan Fees

Minor Works and Internal		R226.25
Altera	tions not affecting the floor area.	
New E	Buildings, erection or additions:	
(a)	For first 20m ²	R 146.32
(b)	For 21m ² - 50 ²	R244.33
(c)	For 51m ² - 90m ²	R361.99
(d)	For 91m ² and above.	R 1571.86 per 10m²
		or part thereof save for a 50% reduction on bone fide
		farming structures utilized for farming purposes in
		excess 91m ² .
(e)	Approval in principle	30% of Building Plan Fee.
(f)	Swimming Pools	R331.82
(g)	Drainage charge	R331.82
(h)	Petrol, Diesel & Gas	R346.89
(i)	Temporary Buildings	R239.81 for each 50m ² or
	part th	nereof.
(j)	Pre-cast Concrete Boundary walls	R 223.81
	not adjacent to a road boundary	
	but exceeding 1,8 meters in height	
	shall require the submission of	

an application with sketch plan.

(k)	Pre-cast Concrete Boundary walls1/2%	of the Value of the R162.88	
(14)	adjacent to a road exceeding fence – Minimum		
	,		
	1,5 meters in height are subject		
	to the submission of application		
	forms and building plans.		
(I)	Hoarding Fees: Deposit per frontage of 10m ² or		
	part thereof	R3092.03	
	Rental per frontage of 10m ² or		
	part thereof	R 143.30	
(m)	Encroachments Balconies not used for living		
	purposes or business purposes.	R 104.07 per 10m ²	
		or part thereof.	
	Balconies 75% enclosed and		
	attached to business premises	R251.88 per 10m ²	
	and not used or part thereof		
	For business purposes.		
	Balconies used for licensed	R1100.76 per 10m²	
	business purposes.	or part thereof.	
	Verandah's	R 107.08 per annum	
	Servitudes and Reserves	R170.43 per annum per 10m or part thereof.	
Town	Planning Ecco		

12. Town Planning Fees

(a) Issuing of Zoning Certificate	R 163.33
(b) Subdivision	
- (1-5 Subs)	R 9364.30
- (6-10 Subs)	R 11215.39
- (Above 10 Subs)	R 12739.81
(c) Consolidation	
- (1-5 Subs)	R9364.30
- (6-10 Subs)	R 11215.39
- (Above 10 Subs)	R 12739.81

	(d) Sp	ecial Consent		R7	7021.60
	(e) Re	zoning			
		- less than 1 ha		R7	295.45
		- 1 ha but less than 5 ha		R8	166.54
		- 5 ha but less than 10 ha		RS	9473.19
		- 10 ha and above		R ′	11542.05
	(f) Ext	ension of Scheme		R7	7295.45
	De	velopment outside Scheme			
		- 1 ha to 5 ha		R8	166.54
		- 6 ha to 10 ha		RS	9473.19
		- 10 ha and above		R 1	11542.05
	(g) Alte	eration, Suspension and Removal of restri	ictive)	
	Co	nditions of title or conditions of establishm	ent	R7	7077.67
	(h) Cl	osure of Roads/Open Spaces		R7	7948.77
	(i) Am	end, Phasing, or Cancellation of layouts		RZ	7404.33
	(j) Exte	ension of scheme		RZ	7404.33
	(k) Ap	peal in all planning application's charge fe	e will	l be 70%	% of the original application fee.
	(I) Cor	nbined application			
	- Re	zoning / subdivisions/ Consolidation/ cond	cerne	ed R′	13828.68
	(m) Er	forcement			
		(h) Other Fines:			
		- Fines as per section 87 and 89 of uMn	geni	Specia	I
		Planning and land use Management b	ylaw	S	As per court order
		- Section 89 Civil Penalties			10 – 100% of value
					of illegal building
					Construction etc.
	(n)	Application for relaxation		R ′	1886.40
f		The above tariff excludes Vat.			
13. <u>Ph</u>	otocopi	es/Plotting Charges:			
		Copies made by scholars	R	1,20	

A4 Photocopy per page	R	1,85

A3 Photocopy	/ per page	R	3.16
A1 G.I.S. prin	t per page	R	6.31
A4 Plotting cc	osts	R	13.93
A3 Plotting cc	osts	R	45.59
A2 Plotting cc	osts	R	68.96
A1 Plotting cc	osts	R	122.41
A0 Plotting co	osts	R	249.22
AO+Plotting c	costs	R	267.42
CD Plotting co	osts	R	101.26
Digital Copies	;	R	58.15
Wide format Photocopying/plo	tting Charges		
A0 size		R4	8.45
A1 size		R3	5.64
A2 size		R2	0.03
A3 size		R3	.81
CD Plotting		R	80.03
The above ta	riff excludes Vat		

14. Landfill Site Tariffs

1.		The tariff for the disposal of refuse at the Curry's Post Landfill Site;-	
	a)	General domestic refuse, inert trade refuse, per 250kg or part thereof.	R56.71
	b)	Mixed refuse (garden, domestic, trade refuse, including builder's rubble)	R56.71
		per 250kg or part thereof.	
	c)	Industrial sludges, subject to agreement and approval by the Landfill	R244.51
		Manager per 250kg or part thereof.	
	d)	Builder's rubble and excavated material per 250kg or part thereof;	R18.50
	e)	Bulk food waste and condemned food per 250kg or part thereof;	R52.90
	f)	Garden refuse, per 250kg or part thereof;	R18.50
	g)	Finely divided excavated material with the maximum stone content of 10%	R8.52
		And maximum stone size of 100mm per 250kg or part thereof;	
	h)	Sawdust and wood waste, per 250kg or part thereof;	R86.40
	Pro	ovided that no charge shall be payable for the disposal of :-	
		i. Garden refuse by bona fide households where such refuse is conveyed	R0.00

		Motor cars, trailers with a normal capacity not greater than 0.5 tonne and	
		Light delivery vehicles with a normal capacity not greater than 1 tonne and	
		Deposited in the garden refuse containers.	
	ii.	Builder's rubble by bona fide householders and casual builders where such	R0.00
		Rubble is conveyed in vehicles with a nominal capacity not greater than 1	
		Tonne and deposited in the demarcated area on the Landfill site.	
	iii.	Garden refuse by bona fide householders where such refuse is conveyed	R0.00
		In vehicles with a normal capacity not greater than 1 tonne and deposited	
		In the demarcated area on the Landfill site.	
	iv.	Soil, ash and sand which the Landfill Site Manager has agreed in advance	R0.00
		Is suitable cover material, delivered in trucks of minimum 5 tonne capacity	
2.	Tai	iff for the voluntary weighing of vehicles (per vehicle).	R45.87
3.	Tha	at parking of a vehicle, trailer or container be not more than 8 hours at the	R518.63
	Cu	rry's Post Landfill Site, or on the road reserve adjacent to the site for each 8	
	Но	ur period (per unit).	
4.	Bui	lding Rubble: deposit payable when submitting a building plan for approval	R1743.77
	An	d refundable upon proof of disposal on the Landfill site.	
5.	Ille	gal dumping: a collection and disposal fee per 1.75m3 container load for	R1721.29
	Re	fuse or rubble dumped on a road verge in front or next to a property.	
6.	Flo	rescent tubes - complete tubes to be deposited in specialised containers	R112.28
	Loc	cated in the recycling area. Per 250kg or part thereof.	

Building Plans & Signs Tariffs

TARIFFS 2020

Commercial Posters	Amount
1 x Stickers	R29.35 per post +R59.74 admin fee
13 x Stickers	R16.77 per post +R59.74 admin fee
10 x stickers	R16.77 per post +R59.74 admin fee
Awareness Posters	
Up to 1 x Posters	R14.73 +R59.74 admin fee
Route Markers x1	R15.15 +R59.74 admin fee
Election Posters x1	

NPO bodies with no Commercial Content/ logo &	R14.15 for x1 poster
Subject to the submission of the NPO Certificate.	
Flags & Banners – Special Events	R199.02 per banner +R179.73 admin fee
Advertising Trailer	R15026.25 per annum
Trailer Daily rate	R1311.00
Estate Agents Pointer Boards	R15026.25 pa +R179.73 admin fee
Details	Tariff fees
Onsite Advertising	
Less than 2m ²	R185.11
No illuminated	R53.36 per m ²

SERVICE STATION & RETAIL SHOPS	
Petrol station	R2065.47per annum +R59.91 admin fee
Banners for advertising	R80.57 per banner +R35.94 admin fee

15. Hall Hire Charges:

HOWICK WEST HALL

1. Profit-making / commercial functions such as Banquet, Theatre and the likes:

	TARIFFS
(a) MAIN HALL	
Charge per 5 hour session:	R 3050
Deposit:	R 3050
TOTAL	R6100

	TARIFFS
(b) Side Hall Charge per 5 hour session:	R 1600

Deposit:	R 2300
TOTAL	R 3900

	TARIFFS
© Main and Side Hall	R 3050
Charge per 5 hour session:	
Deposit:	R 3050
TOTAL:	R 6100

2. For activities relating to Elections:

	TARIFFS
(a) Main Hall Charge per 5 hour session:	R 3050
Deposit:	R 3050
TOTAL:	R6100

3. Fundraising, sporting, religious, political and cultural, and education functions: Preparation Time R520 per session

	TARIFFS
(a) Main Hall Charge per 5 hour session:	R 1600
Deposit:	R 1600
TOTAL:	R 3200

	TARIFFS
(b) Side Hall	R 1000
Charge per hour session:	
Deposit:	R1000
TOTAL:	R2000

	TARIFFS
(c) Main and Side Hall	R 2300
Charge per 5 hour session:	
Deposit:	R 2300
TOTAL:	R 4600

4. Social functions such as Weddings, Receptions, Parties, Choir performance and the likes: Preparation Time R550 per session

	TARIFFS
(a) Main Hall Charge per 5 hour session:	R 2300
Deposit:	R 2300
TOTAL:	R 4600

	TARIFFS
(b) Side Hall Charge per 5 hour session:	R 1750
Deposit:	R 2200
TOTAL	R 3950

	TARIFFS
(c) Main and Side Hall	R 2550
Charge per 5 hour session:	
Deposit:	R 2550
TOTAL:	R 5100

HILTON HALL

1. Profit-making / commercial functions such as Banquets, Theatre and the likes: Preparation time R350 per session

	TARIFFS
(a) Main Hall Charge per 5 hour session:	R 2550
Deposit:	R 2550
TOTAL:	R 5100

	TARIFFS
(b) Verandah only Charge per 5 hour session:	R 2550

Deposit:	R 2550
TOTAL	R 5100

	TARIFFS
(c) Main Hall and Verandah Charge per 5 hour session	R 1750
Deposit:	R 2550
TOTAL:	R 4300

2. For activities relating to Elections:

	TARIFFS
(a) Main Hall	R 2300
Charge per 5 hour session:	R 2300
Deposit:	
TOTAL:	R 4600

	TARIFFS
(a) Verandah only Charge per 5 hour session:	R1750
Deposit:	R 2550
TOTAL:	R4300

	TARIFFS
© Main Hall and Verandah	R 3450
Charge per 5 hour session:	
Deposit:	R 3450
TOTAL:	R 6900

3. Fundraising, sporting, religious, political and cultural, and education functions: Preparations time R450 per session

	TARIFFS
(a) Main Hall Charge per 5 hour session:	R950
Deposit:	R950
TOTAL:	R 1900

	TARIFFS
(b) Verandah only Charge per 5 hour session:	R950
Deposit:	R950
TOTAL:	R 1900

	TARIFFS
(c) Main Hall and Verandah	R 1750
Charge per 5 hour session:	
Deposit:	R 1750
TOTAL:	R 3500

4. Social functions such as Weddings, Receptions, Parties, Choir Performances and the likes: Preparation time R 300 per session

	TARIFFS
(a) Main Hall Charge per 5 hour session:	R 2300
Deposit:	R 2300
TOTAL:	R 4600

	TARIFFS
(b) Verandah only Charge per 5 hour session:	R 1000
Deposit:	R 2300
TOTAL:	R 3300

	TARIFFS
(c) Main Hall and Verandah	R 2300
Charge per 5 hour session:	
Deposit:	R 2300
TOTAL:	R 4600

MPOPHOMENI HALL, ELIJAH HALL, MULTIPURPOSE AND YOUTH THEATRE

1. Profit-making / commercial functions such as Banquets, Theatre and the likes:

	TARIFFS
(a) Main Hall Charge per hour session:	R 1750
Deposit:	R 1750
TOTAL:	R 3500

2. For activities relating to elections:

	TARIFFS
(a) Main Hall Charge per 5 hour session:	R 1750

Deposit:	R 1750
TOTAL:	R3500

3. Fundraising, sporting, religious, political and cultural, and educational functions:

	TARIFFS
(a) Main Hall	R 1000
Charge per 5 hour session:	
Deposit:	R 1750
TOTAL:	R2750

4. Social functions such as Weddings, Receptions, Parties, Choir Performances and the likes: Preparation time R258.37 per session

	TARIFFS
(a) Main Hall Charge per 5 hour session:	R 1750
Deposit:	R 1750
TOTAL:	R 3500

HOWICK SOUTH HALL AND EMANDLENI HALL

1. Profit-making / commercial functions such as Banquets, Theatre and the likes:

	TARIFFS
(b) Main Hall Charge per 5 hour session:	R 1000
Deposit:	R1000
TOTAL:	R 2000

2. For activities relating to Elections:

Preparation time R124.34 per session

	PROPOSED TARIFFS
(a) Main Hall Charge per 5 hour session:	R 900
Deposit:	R 900
TOTAL:	R 1800

3. Fundraising, sporting, religious, political and cultural, and educational functions: Preparation time R130 per session

	TARIFFS
(a) Main Hall Charge per 5 hour session:	R 900
Deposit:	R 900
TOTAL:	R1800

4. Social functions such as Weddings, Receptions, Parties, Choir Performances and the likes: Preparation time R259 per session

	TARIFFS
(a) Main Hall Charge per 5 hour session:	R 900
Deposit:	R 900
TOTAL:	R1800

KWA-MEVANA HALL AND CEDARA VILLAGE HALL

5. Profit-making / commercial functions such as Banquets, Theatre and the likes:

	TARIFFS
(b) Main Hall Charge per hour session:	R 1750
Deposit:	R 1750
TOTAL:	R 3500

6. For activities relating to elections:

	TARIFFS
(b) Main Hall Charge per 5 hour session:	R 1750
Deposit:	R 1750
TOTAL:	R 3500

7. Fundraising, sporting, religious, political and cultural, and educational functions:

	TARIFFS
(b) Main Hall	R 1000
Charge per 5 hour session	
Deposit:	R 1750
TOTAL:	R 2750

8. Social functions such as Weddings, Receptions, Parties, Choir Performances and the likes: Preparation time R324 per session

	TARIFFS
(c) Main Hall Charge per 5 hour session:	R 1750
Deposit:	R 1750
TOTAL:	R 3500

LIDGETON HALL

9. Profit-making / commercial functions such as Banquets, Theatre and the likes:

	TARIFFS
(c) Main Hall Charge per hour session:	R 1750
Deposit:	R 1750
TOTAL:	R 3500

10. For activities relating to elections:

	TARIFFS
(c) Main Hall Charge per 5 hour session:	R 1750
Deposit:	R 1750
TOTAL:	R 3500

11. Fundraising, sporting, religious, political and cultural, and educational functions:

	TARIFFS
(d) Main Hall Charge per 5 hour session	R 1000
Deposit:	R 1750
TOTAL:	R 2750

12. Social functions such as Weddings, Receptions, Parties, Choir Performances and the likes: Preparation time R323 per session

TARIFFS

(d) Main Hall Charge per 5 hour session:	R 1750
Deposit:	R 1750
TOTAL:	R 3500

- 13. Fees for the use of the Dorris Robbins Room at the Howick Library:
 - (a) Promotion of culture i.e. Book discussions, art evaluation or educational instruction Free

(b) Religious services and charitable institutions	R 350 per session
(c) Commercial undertakings	R 550 per session

These fees are per session. Morning session 8am to 12 noon and afternoon session 1pm to 5 pm

- NOTE: (i) Functions of Provincial and National acclaimed artists are NOT covered on these tariffs as written requests will have to be made to the Municipality.
 - (ii) A cancellation fee of 15% of the hire charge will be applicable should the booking be

cancelled one month before the event. Should a request for cancellation be received at any time 2 weeks prior to the date of the event, the hire charge or deposit will be forfeited.

16. Animal Pound Charges

- R8.37 per Kilometer per animal
- Cost plus 10%
- Large Animals e.g. Cattle R135.75 per day
- Small Animals e.g. Sheep R90.50 per day
- R256.11 per animal

17. uMngeni Municipality Sports Complex

Field 1

Ad-hoc day Activities	Deposit	=	R2450
	Charge	=	R 400
Ad-hoc Night Activities	Deposit	=	R 2450

			Charge	9	=	R650 /hr
		Season Bookings Day	Deposi	t	=	R 3950
			Charge	e p/day	=	R 150
		Season Booking Night	Deposi	t	=	R3950 /Season
			Charge	e p/night	=	R350 /hr
	2.	Field 2				
		<u>Ad – hoc Day</u>	Deposi	t	=	R2450
			Charge	9	=	R150
		Ad-hoc Night	Deposi	t	=	R2450
			Charge	9	=	R 150
		Season Booking Day	Deposi	t	=	R 3950 /hr
/Seasc	'n					
			Charge	9	=	R 100/Day
		Season Booking Night	Deposi	t	=	R 3950 /Season
			Charge)	=	R 150.00 /hr
3.	Indoor	Centre				
		Ad-hoc (Lights Day & Night	Deposi	t	=	R 2450
			Charge)	=	R 250.00
		Season Booking	Deposi	t	=	R 3950
			Charge	9	=	R 250.00
	4.	Bar and Restaurant				
		Electricity	=	As met	ered	
		Water	=	As met	ered	
		Lease	=	As per	Bid	
		Deposit	=	R 1226	8.63 /ye	ar
		Maintenance	=	Clean e	entire gra	and stand facility
		Admin responsibility	=	Report	to Munio	cipality on users monthly

5. <u>Gym</u>

Electricity	=	As metered
Water	=	As metered
Lease	=	As per Bid
Deposit	=	R 12820.71 /year
Maintenance	=	Clean entire Indoor Centre
Admin Responsibilities	=	Report to Municipality on users monthly

18. Ranking and Transport Permit Fees

1.1 Minibus Taxi

R 360.40 per annum plus R66.74 Application fee non refundable

1.2 Buses (GVM greater than 3500kg)

R200.22 per annum plus R66.74 application non refundable

1.3 Metered Taxi (Less than 5 seats)

R200.22 per annum plus R66.74 application fee non refundable

1.4 Tour and Transport Vehicles

R333.72 per annum plus R66.74 application fee non refundable

1.5 Scholar Transport Vehicles

R 333.72 per annum plus R66.74 application non refundable

1.6 Lost and Renewal

50% of initial fee plus R66.74 application fee non refundable

1.7 Replacement permit R400.54

19. Cemetery Tariffs

Resident

- i. Opening Grave for exhumation R1160 (incl 15% VAT)
- ii. Internment of ashes R1160 (incl. 15% VAT)
- iii. Opening of single grave for internment:

- a. to depth of 1,85m (adult/child under 12months, incl. stillborn)R1090 (incl 15% VAT)
- iv. b.to depth of more than 1,85m, for each additional 300mm R105(incl 15% VAT)
- v. Purchase of single grave plots in perpetuity/reserved R2222 (incl 15% VAT)
- vi. Permission to erect memorial R210 (incl. 15% VAT)
- vii. An additional R250 (incl 15% VAT) is payable for burials taking place between 16h00 on one day through to 9h00 the following day over weekends and holidays.

All charges are payable in advance.

Non-Resident

(As per numbering above - all tariffs incl of 15% VAT).

- I. R1760
- II. R1760
- III. R1760
- IV. R105
- V. R2550
- VI. R420

This should apply to all Cemeteries: Valley of Rest, Lions River, Currys Post, Mpophomeni, Hilton Garden of Remembrance, Miller Street - memorial wall only as all other reserved graves have been paid for and there are no other burial sites, similarly for Prospect Road Cemetery.

Interest on all arrear accounts will be charged at the rate of 1% per month and any part of a month shall be considered as a full month.

The date on which this notice will be first displayed on the municipal notice board is 01 July 2022.

These tariffs will come into operation on 1 July 2022.

Municipal Manager

P O Box 5 HOWICK 3290



ASSESSMENT OF GENERAL RATES FOR 2022/ 2023

MUNICIPAL NOTICE NO: 12/2022

ASSESSMENT OF GENERAL RATES FOR 2022/ 2023

Notice is hereby given in terms of Section 14 of the Local Government: Municipal Property Rates Act No 6 of 2004, that by Resolution taken 31 May 2022 the Council of uMngeni Municipality has resolved to determine the rates payable on all ratable property within the area of uMngeni Municipality for the financial year 1 July 2022 to 30 June 2023 at 1.283 cents in the rand on the market value of the property as stated in the valuation roll.

All rebates and exemptions are contained in the Rates Policy and may in certain instances be applied to the rate as assessed above.

General:

- 1. Rates will be payable monthly in twelve (12) equal installments with the first installment payable on 31 July 2022 and the last installment payable on the 30 June 2023.
- 2. The date on which the determination of rates came into operation is 01 July 2022.
- 3. Any rates remaining unpaid for a period longer than 3 months will be subject to legal action to be instituted to recover the arrear amount.
- 4. Any rates that are not paid on the due date will be subject to interest at the rate of 1% per month or part thereof.
- 5. The date on which the notice was first displayed on the Municipal Notice Board is 01 July 2022.
- This notice is also available on uMngeni Municipality's website <u>www.umngeni.gov.za</u>
- 7. Pensioner and disability rebate will be granted to qualifying persons whose income doesn't exceed R 13 000 per month (Pensioners will apply for rebate for the rate Policy)
- 8. The municipality will grant 1% discount on early payment to all customers
- 9. A collection of 0% will be raised on the amount outstanding on 28 February 2023

MUNICIPAL MANAGER PO BOX 5 HOWICK 3290

PROVINCIAL NOTICE 246 OF 2022

UGU DISTRICT MUNICIPALITY

TARIFF OF CHARGES 2022/2023 WITH EFFECT FROM 1 JULY 2022 (EXCLUDING VAT)

1. COUNCIL'S CHARGES FOR WATER SUPPLIED TO CONSUMERS

- (a) All consumers with a private water connection will be liable for the payment of a basic cost irrespective if water is supplied or not. The basic cost shall be calculated by multiplying the quota of a consumer by the amount of the basic cost.
- (b) In 2022/2023 financial year there will be no increment on the basic charge.
- (c) Charges for water supplied shall be calculated by multiplying the consumption of the consumer by the applicable tariff code, by category of consumer.
- (d) The following tariff and basic costs will be implemented on all accounts submitted on or after **1 July 2022** based on the quota as allocated to the meter.
- (e) The production cost incurred by the municipality in producing one (1) kilolitre of water is **R17.30** excluding VAT.
- (f) The 6 kilolitres free will only be limited to indigent customers. Non indigent customers will be charged on all water usage.
- (g) All overdue accounts will be charged 6.5% interest per annum.
- (h) The deposit amounts for new connections per quota will be as follows: R550.00 for Urban customers, R200 for Rural customers and R1000 for Tenants.

CONSUMPTION CHARGE

1. Properties zoned as Special and General Residential - Category A

A: INDIGENTS CUSTOMERS

	2021/2022	2022/2023	% Increase	
0 to 6 Kl	Free	Free	Indigent only	Indigent customers
7 – 39kl	17.54	18.68	6.50%	
40 – 51kl	27.96	29.78	6.50%	
>52kl	31.50	33.55	6.50%	

B: NON-INDIGENTS CUSTOMERS

	2021/2022	2022/2023	% Increase	
0 – 39kl	17.54	18.68	6.5%	
40 – 51kl	27.96	29.78	6.5%	
>52kl	31.50	33.55	6.5%	

2. Multi-unit residential - Estates AND OTHER bulk users

Total Monthly Quota as per Service Level Agreement- Category B					
	2021/2022	2022/2023	% Increase		
For water consumption	15.98	18.68	Adjusted to normal residential tariff		
For water drawn in excess of quota	31.58	33.63	6.5%		

3. Commercial, Industrial or other- Category C

For water consumption up to quota	16.98	19.68	Business and government charged R1 more than Residential which is R1 above break-even	
For water drawn in excess of quota	35.03	37.31	6.5%	

4. Special Category - Category D

Basic to be determined as per Service Level
Agreement
Water Consumption determined as per Service
Level Agreement

5. Harry Gwala District Municipality

	2021/2022	2022/2023	% Increase	
For water consumption	7.76	8.26	6.5%	

BASIC CHARGE

1. Category A to D (i.e. Residential and Special Residential Properties)

(a) A monthly basic charge per kilolitre quota (or part thereof) per day which cost shall be paid at Council's option by the consumer and/or legal owner of the property serviced by the meter -R165.11

Consumers residing in areas currently categorised as rural areas by the municipality will receive a 75% rebate on the basic charge.

(b) A monthly basic charge per kilolitre quota of **0.71 kilolitres** per day, which cost shall be paid at Council's option by the consumers residing in areas currently categorised as sub-economic by the municipality – **R117.23**

2. Water and Sanitation Basic Charges- other

Category	Adjusted billing to
Schools	One Basic per meter + Charge per Kilolitre
Religious institutions & non-profit organisations	One Basic per meter + Charge per Kilolitre
Industrial	Calculated Quota

3. COUNCIL'S CHARGE FOR A NEW WATER AND SANITATION CONNECTION

4.1 **WATER**

SIZE	2021/2022	2022/2023	%
			Increase
15 mm [Other]	4,303.59	4 583.32	6.5%
20 mm	7,795.69	8 302.41	6.5%
25 mm	10,103.83	10 760.58	6.5%
40 mm	15,813.27	16 841.13	6.5%

SIZE		Deposit Required	
50mm	Cost plus 10%	12,000.00	
75mm	Cost plus 10%	13,000.00	
100mm	Cost plus 10%	14,000.00	
50mm combination	Cost plus 10%	16,000.00	

4.2 SANITATION

SIZE	2021/2022	2022/2022	% Increase
110mm standard connection, 6m from the boundary of the property to be connected	2,742.96	2 921.25	6.5%
160mm Standard connection 6m from the boundary of the property to be connected	3,528.24	3 757.58	6.5%
SIZE	2021/2022	2021/2022	
110mm under gravel, situated more than 6m from boundary of the property to be connected	Cost plus 10%	Cost plus 10%	

160mm under gravel, situated more than 6m from boundary of the property to be connected	Cost plus 10%	Cost plus 10%	
110mm under tarmac road, situated more than 6m from boundary of the property to be connected	Cost plus 10%	Cost plus 10%	
160mm under tarmac road, situated more than 6m from boundary of the property to be connected	Cost plus 10%	Cost plus 10%	

5. COUNCIL'S CHARGES FOR MISCELLANEOUS SERVICES

	SERVICE	2021/2022	2021/2022	% INCREASE
5.1	Testing water meters 15 mm and 20 mm	1,768.99	1,883.97	6.5%
5.2	Reconnection/Requested Disconnection of supply	373.33	397.60	6.5%
5.3	Reconnection of supply outside working hours	1,628.25	1,734.09	6.5%
5.4	Restriction (Credit control)	382.43	407.29	6.5%
5.5	Disconnection (Credit control)	892.33	950.33	6.5%
5.6	Special meter readings	1,274.72	1 357.58	6.5%
5.7	Inspection of leaks in terms of Section 23(c)	1,701.50	1 812.09	6.5%
5.8	Any other service	N/A	N/A	
5.9	For water drawn from an unmetered point of supply per hour or part thereof	1,300.23	1 384.74	6.5%
5.10	For water drawn from a hydrant standpipe	17.54	18.68	6.5%
5.11	Availability charge per fire hydrant standpipe	134.35 per month per fire hydrant	143.08 per month per fire hydrant	6.5%
5.12	Water supplied by tanker less/equal to 6kl	1,838.78	1 958.30	6.5%
5.13	Plan approval fee	404.54	430.84	6.5%
5.14	Inspection Fee per visit	823.31	876.83	6.5%
5.15	Manual Clearance Certificates Fee	856.05	911.69	6.5%
5.16	Electronic Clearance Certificates Fee	425.18	452.82	6.5%
5.17	Drainage Certificate Fee	334.31	356.04	6.5%
5.18	Application in terms of New Planning Act	4,158.16	4 428.44	6.5%
5.19	Town Planning Applications	404.54	430.84	6.5%
5.20	Miscellaneous charges	Cost + 10%	Cost + 10%	
5.21	Administration fee/ Town Planning related matters	327.49	348.78	6.5%
5.22	Administration fee/ Town Planning related matters	823.31	876.83	6.5%

6. COUNCIL'S CHARGES FOR SANITATION SERVICES

		2021/2022	2022/2023	%
		- , -	- ,	INCREASE (DECREASE)
6.1	Waterborne Sanitation (All Areas) Residential			
	Basic Charge (per unit / per property)	269.16	269.16	0.00%
	Charge per kilolitre (water consumption)	5.46	5.81	6.5%
	Conservancy with a Main line facility to Pay 2 x basic fee	538.32	538.32	0.00%
	Industrial/Commercial			
	Basic Charge (per quota)	269.16	269.16	0.00%
	Charge per kilolitre	6.90	7.90	R1 above residential
	For any sewage effluent delivered to the	40.96	43.62	6.5%
	sewerage works for processing, per kilolitre or part thereof			
6.3	Conservancy Tank Clearances (All			
	Ugu) Residential			
	Basic Charge (per unit/ per property)	269.16	269.16	0.00%
	Charge per kilolitre (water consumption)	5.46	5.81	6.5%
	SINGLE RESIDENTIAL UNITS			
	 FIRST LOAD 100% OF 			
	APPROVED TARIFF -	813.75	866.64	Market related
	 SECOND LOAD 70% OF 	569.25	606.25	30% rebate
	APPROVED TARIFF-	505.25	000.25	50 /0 100000
	 THIRD LOAD AND MORE 			
	50% OF APPROVED	406.88	433.33	50% rebate
	ON CONDITION THAT THERE IS A SPLIT OF GREY AND BLACK WATER As approved by a municipal inspector			
	Industrial/Commercial			
	Basic Charge (per quota)			
	Charge per kilolitre	269.16	269.16	0.0%
	Conservancy tank customers will receive	7.9	8.41	6.5%
	one load per month included in the basic charge tariff			
	Charge Lann			
		012 75	000 01	Maulust
6.4	Adhoc Vacuum tanker services (All Ugu) For each draw requested	813.75	866.64	Market related

		2021/2022	2022/2023	% INCREASE (DECREASE)
6.5	Removal of conservancy tank effluent: -			
	 For the removal of conservancy effluent per load or part thereof after normal office hours (Monday to Friday). 	3,222.28	3,431.73	6.5%
	An applicant for the supply of a conservancy service shall pay a deposit equivalent to the rand value of the number of estimated additional monthly draws anticipated.			
6.6	 Conservancy tank additional draws are performed on a cash basis, unless there is a consumer account reflecting an appropriate deposit. 	546.56	582.07	6.5%
	 Conservancy tank draws shall be performed within 48 hours of request and/or confirmation of receipt of monies. 	556.82	593.01	6.5%
	 It is the responsibility of the person requesting a draw to get a reference number for follow-up queries. 	390.41	415.79	6.5%
6.7	Septic Tank Charge: - Umdoni Municipality - Per Draw Provided:	2,048.18	2,181.31	6.5%
	 i) The septic tank must be located and exposed by the owner. ii) The effluent in the septic tank must be liquefied by the owner. iii) The septic tank must be accessible for removal. This service is performed on a cash basis only. 			
6.8	Leachate Removal Charge: - Umdoni Municipality	367.66	301 56	6.5%
		367.66	391.56	6.5%

7. <u>Tariff of charges for GIS Copies of Maps</u> – all prices excl vat

Size	Colour Copy		Black and White Copy		Standard photo Copy		% Increase / (Decrease)
	2021/2022	2022/2023	2021/2022	2022/2023	2021/2022	2022/2023	
AO	417.76	444.91	208.87	222.45	-	-	6.5%
A1	313.30	333.66	156.64	166.82	-	-	6.5%
A2	208.87	222.45	97.56	103.90	-	-	6.5%
A3	126.13	134.33	62.65	66.72	10.42	11.10	6.5%

	103.43		52.20	55.59	4.17	4.44	6.5%
A4							
Electronic Soft copy	103.43	110.15					6.5%
on CD					-	-	
	85.26		52.20	55.59			6.5%
Images (per MB)							

8.1 CAPITAL CONTRIBUTIONS FOR 2022/2023

Capital contribution shall be based on the actual demand and actual current cost that each development requires as calculated by a registered Civil Engineer and agreed to by Ugu Water Services Authority. The design shall be in terms of the Guidelines for Engineering Services and the National Building Regulations (SANS 0400).

8.2 <u>QUOTA</u>

Quota can be bought at the rate (tariff) applicable when the development was constructed.

8.3 NUMBER OF BASIC CHARGES

Number of Basic charges shall be based on the actual number of units for each property. The number of basic charges shall be calculated as per the Guidelines for Engineering Services and based on the number of units, unit size and consumption per unit.

9. INDUSTRIAL EFFLUENT CHARGES

The charges payable by the owner or occupier, as the case may be, of the manufacturing premises for the use of the Council's sewers in respect of the discharge and conveyance therein of trade effluent from the manufacturing premises, including the use of the Council's sewage purification works for purification of the trade effluent, shall be determined in accordance with the provisions of this by-law. Accounts will be rendered as soon as possible after each period of six months ending on 31st December, or 30th June of each year and shall apply to such periods. Where during any such six monthly period there has been a change of ownership or occupancy necessitating an apportionment of the amount due to the Council, the Council will apportion the amount between the parties concerned in a manner proportionate to the quantity of trade effluent discharged during the relevant respective periods of ownership or occupancy. Nothing herein shall be construed as preventing the Council from submitting accounts on a monthly basis should such practice be considered more expedient by the Council.

The General Manager: Water Services may base the trade effluent charge as described in paragraph (p) section (a), on the highest COD of one, or more samples collected from the trade effluent sampling point.

The charge to be levied by the General Manager: Water Services in respect to trade effluent discharged into its sewers from manufacturing premises shall be assessed in accordance with the following formula: -

 $R = A + ((COD/1000) \times B)$

WHERE

- R is the rate in cents per kilolitre due to the Council.
- A is the basic carriage tariff expressed in cents per kilolitre, determined annually in advance by the Council. The value of A is R 9.38
- B is the basic treatment tariff expressed in cents per kilogram of COD, determined annually in advance by the Council. The value of B is R0.89
- COD is the chemical oxygen demand value expressed in milligram of COD per litre of effluent recorded in

snap samples of effluent collected as and when deemed fit by the General Manager: Water Services.

The charges payable by the owner or occupier will also include any other charges as may be applicable.

- A copy of the methods of chemical analysis and testing procedures used to determine the COD for the purpose of calculating the charge equation described above shall be kept available by the General Manager: Water Services for inspection by the owner or occupier of any premises concerned. The method of chemical analysis will in all respects follow the STANDARD METHODS FOR WATER ANALYSES published by the SOUTH AFRICAN BUREAU OF STANDARDS being SABS METHOD 1048 – CHEMICAL OXYGEN DEMAND OF WATER.
- In the absence of any direct measurement, the quality of trade effluent discharged into the Council's sewers from any manufacturing premises during any period shall be estimated and determined by the General Manager: Water Services by reference to the quantity of water consumed on such premises during such period. The quantity of water consumed on such premises shall be determined by reference to the Council's water meters in the case of water obtained from the Council and by meter or by calculation in the case of water obtained from the Council and by meter or by calculation in the case of water obtained from the council and by meter or by calculation in the case of water obtained from any other source, including water emerging from material processed on the premises. In determining the quantity of trade effluent so discharged, due allowance shall be made for the quality of water which it is estimated is used for domestic purposes including gardening on such premises or any other purpose not resulting in the discharge of trade effluent and for water present in the final products or materials produced on such premises and, generally, the District Municipality shall take into consideration such matters as will enable it to estimate for the purpose of the by-laws the quantity of trade effluent discharged as aforesaid during any given period.

Industries linked to water borne sewer will be liable for the sanitation basic fee and charges per kilolitre as per charges set, over and above the industrial effluent charge, based on the calculated quota.

Description	2020/2021	2021/2022	
	R	R	
The charges for any sewage delivered for disposal to any Council facilities shall be assessed by an authorised officer in accordance with the prescribed tariff of charges:			
(a) Disposal of trade effluent from within the Council's area of jurisdiction delivered by private road tanker to Council facilities			
Per tanker load	R900.39	R958.91	6.5%
(b) Disposal of trade effluent from without the Council's area of jurisdiction delivered by private road tanker to Council facilities			
Per tanker load	R1,615.40	1,720.40	6.5%
(c) Disposal of domestic effluent from within or without the Council's area of jurisdiction to Council facilities			
(i) delivered by private road tanker per kilolitre, measured as the nominal carrying capacity, of the tanker	R269.22	R286.72	6.5%
(ii) delivered by private road haulage in drums per drum of capacity not exceeding 150 litres	R53.83	R57.33	6.5%

10. ACCEPTANCE OF SEWAGE DELIVERED BY ROAD HAULAGE

11. TARIFFS FOR INSTALLATION OF BASE TELECOMMUNICATION STATIONS

The MONTHLY tariffs for the new installation and the renewal of existing leases of base telecommunication stations on municipal property shall be as per the below mentioned tariff of charges:

- R9,192.25 (R8,631.22) on property with an existing structure. *Tower erected on Municipal land (a Greenfield site)*

- R4,596.11(R4,315.60) for Co-Locators (Sub-leases) Billed to the main lessee, applicable to new leases signed or renewed after 1 July 2012

-R1 838.45 (R1,726.24) for antennae's with no base stations Dependant on technical criteria, frequency emissions and site size being no greater than 5m2

It should be noted that for a single installation, a lease agreement will be entered into with one service provider. In the event of co-use of telecommunications masts by cellular network providers, the primary service provider with whom the municipality entered into lease agreement will be responsible for the account.

The renewal of existing leases will be as per the signed SLA

The escalation percentage will be as per the signed SLA

12. OFFENCES AND PENALTIES

Any offences and/or penalties raised by the municipality shall be affected as per Part 7 (General Provisions), clause 34, of the Gazetted Water Services Bylaws, as adopted in terms of Section 21 of the Water Services Act, Act No. 108 of 1997.

ENVIRONMENTAL HEALTH PROPOSED TARIFFS AND CHARGES

		2021/2022	2022/2023	
	FINES			
	PUBLIC HEALTH HAZARDS AND PUBLIC HEALTH NUI	SANCES		
1	Causing of public health hazard or nuisances		1,500.00	New
	FOOD		• ·	
2	Failure to operate a food handling premises with a valid certificate of acceptability		1,000.00	New
3	Failure to comply with standards and requirements for food Premises including butcheries (handling of meat), and caterers		1,000.00	New
4	Failure to comply with standards and requirements for the storage and transport of food		500.00	New
5	Failure to comply with general requirements for vending carts		500.00	New
4	Failure to display a valid COA		500.00	New

		WATER POLLUTION		
6		Failure to comply with wastewater runoff and disposal from premises which may impact on public health	1,000.00	New
7		Dumping/littering and/or disposal of any waste in an unauthorised area	1,000.00	New
8		Failing to maintain uninterrupted and adequate water supply to premises	1,000.00	New
		SANITARY SERVICES		
9		Failure to maintain the fat/grease trap in good order	1,500.00	New
10		Failure to comply with condition of toilets, urinals, backyards and refuse areas	1,500.00	New
11		Failure to keep drains, sanitary fitments, and sewer systems in good order	1,500.00	New
		CHILD – CARE FACILITIES		
12		Failure to comply with the environmental health requirements of childcare services	2,000.00	New
		DISPOSAL OF THE DEAD		
	13	Failure to operate funeral undertaker's premises without a valid certificate of competence	2,000.00	New
	14	Failure to comply with the conditions of certificate of competence for funeral undertakers and mortuary	2,000.00	New
		BURIAL SITES AND BURIALS		
	15	Failure to comply with the minimum requirements for a crematorium facility	2,500.00	New
	16	Failure to comply with the requirements for transportation of mortal remains	0.500.00	News
		KEEPING OF ANIMALS	2,500.00	New
		Failure to comply with the requirements for premises of		
17		keeping of animals	1,000.00	New
		SCHEDULED TRADES		
18		Conducting a scheduled trade operation without approval	2,500.00	New
		CHARGES		
		FOOD		ľ
1		Issuing of Amendment, Renewal or Duplicate Certificate of Acceptability	500.00	New
2		Application fee for caterers' events permit	200.00	New
3		Re-inspection of a food premises for finalisation of issuing of Certificate of Acceptability	500.00	New

	DISPOSAL OF THE DEAD		
4	Issuing Certificate of competence in respect of funeral undertakers and mortuaries	1,000.00	New
5	Permit to operate a crematorium	1,000.00	New

13. SPORTFIELDS AND MULTI – COURTS TARIFFS 2022/2023

	SERVICE	2021/2022	2022/2023	
1	SOCCER FIELDS			
	1.1 Ad Hoc Daily Charges - Sporting Events			
	(Per field or part thereof).			
	1.1.1 Hire by clubs, associations, schools, welfare organisations and Religious Organisations			
	If a gate levy or event fee is charged, then the hire fee will be either 15% of gross gate levy or the tariff, whichever is the greater. PER GAME			
	- FIELD A	850.38	905.65	6.5%
	- FIELD B	589.52	627.84	6.5%
	- FIELD C	589.52	627.84	6.5%
	1.1.2 Hire by Professional clubs:			
	(i) Soccer Match - FIELD A	3,130.23	3,333.69	6.5%
	- FIELD B	2 608.51	2,778.06	6.5%
	- FIELD C	2 608.51	2,778.06	6.5%
	1.1.3 Hire by Professional Clubs for training sessions only (Per day or part thereof) one day prior to the day of the match - FIELD B only			
	1.2 Hire Flood Lights - Per hour or part thereof	589.52	627.84	6.5%
	1.2.1 Schools and amateur clubs - FIELD A (100 lux)	139.12	148.16	6.5%
	- FIELD B (100 lux)	139.12	148.16	6.5%
	1.2.2 Practice - MAIN FIELD (200 lux)	243.46	259.28	6.5%
	- FIELD B (200 lux)	243.46	259.28	6.5%
	1.2.3 Event - MAIN FIELD (500 lux)	939.06	1,000.10	6.5%
	1.3 Corporate Events - Daily Charges			

	- FIELD A	7 929.91	8,445.35	6.5%
	- FIELD B	6 740.26	7,178.38	6.5%
	Flood Lights - as per hourly charge item 1.2			
2	MULTI-COURT CHARGES			
	Netball, Volleyball, Basketball, Korfball, Other			
	2.1 DAILY CHARGES per Court			
	per session to a maximum of 4 hours,	122.90	130.89	6.5%
	Thereafter per hour or part thereof.	19.98	21.28	6.5%
	2.2 MONTHLY CHARGES per court			
	per court, applicable to clubs, schools, & associations.	265.19	282.43	6.5%
	2.3 HIRE FLOOD LIGHTS - Per hour or part thereof			
	2.3.1 Schools and Amateur clubs	193.03	208.58	6.5%
	2.3.2 Commercial users	286.94	305.59	6.5%
3	OTHER			
	DAILY CHARGES			
	3.1 Use of ablutions/ changerooms			
	for sporting and other events taking place outside the facility (per change room unit)	643.43	685.25	6.5%
	3.2 CLUB HOUSE			
	(i) Hire of functions room only, not connected with an event at the stadium, per 4 hour or part thereof.	208.67	222.23	6.5%
	(ii) V.I.P. Lounge - Per hour per room.	391.27	416.70	6.5%
	3.3 Driving schools - Driver training in the parking area- per month	408.67	435.23	6.5%
4	INDOOR CENTRE			
4.1	Balls, Dances, Discotheques, Banquets,			
	Exhibitions, Concerts, Shows, Competitions,			
	Conferences, Promotions, Pageants, Funerals, Memorial Services, Isikhumbuzo.			
	(i) Per hour or thereof (min 4 hours hire) - weekdays	208.67	222.23	6.5%

	(ii) 50% for setting up/breaking down per hour Weekends	521.70	555.61	6.5%
4.2	Weddings, Thanksgiving, Birthdays, Graduation Ceremonies, Engagements, Umemulo			
	(i) Per hour or part thereof (min 4 hours hire)			
	(ii) 50% for setting up/breaking down per hour			
	Public assemblies, Lectures, Meetings, Seminars and Workshops			
4.3	Religious Services, Inkonzo yePhasika, School entertainment and functions			
	(i) Per hour or part thereof (min 4 hours hire)	173.90	185.20	6.5%
	(ii) 50% for setting up/breaking down per hour			
4.4	Public assemblies, Lectures, Meetings, Seminars and Workshops			
	(i) Per hour or part thereof (min 4 hours hire)	608.66	648.22	6.5%
	(ii) 50% for setting up/breaking down per hour			
4.5	Sport, Recreation and Cultural practices, competitions and tournaments incl. music, drama and dance			
	(i) For once off events and tournaments			
	per hour or part thereof (min 4 hours hire)	434.75	463.01	6.5%
	(ii) Club/Association/Federation training and coaching,			
	per hour or part thereof (min 4 hours hire)	260.85	277.81	6.5%
	(iii) 50% for setting up / breaking down per hour.			
5	ADDITIONAL CHARGES:			
	(i) Security			
	When security is required in the case of high risk, events such as large crowds, school functions, parties and disco techs, amongst others, the department will arrange security for the protection of the council asset at the expense of the hirer, giving due notification.			
	(ii) Fireman, Medical and Disaster Management attendance			
	For the attendance of a Fireman, Medical and Disaster Management on duty at the facility, as required by law. Such charges are payable in terms of the General By- laws.			
	(iii) Equipment and Accessories			

Any equipment or accessories required will be charge separately.	
(iv) Portable Seating	
Portable seating for utilisation off site will be charged at R0.60 per seat per day excluding cost to move and replace post event. The hirer will also be responsible for insurance of seats and damages.	
(v) Deposit	
All Club House and Indoor Centre bookings shall be charged a deposit of R2,000 which shall be paid 3 days before the event to secure the booking. The deposit is refundable in 14 days and shall be directly deposited in the hirer's account upon claim.	
(vi) Third Party Claims	
Council reserves the right to claim for damages to 3rd party property from the hirer should such claims be directly linked to the event.	
(vii) Rebate on Tariff	
Only upon authorisation by the Municipal Manager shall a tariff rebate be considered in respect of sports fields, Multi-courts, and the Indoor Centre tariff of charges.	

14. PROMOTION OF ACCESS TO INFORMATION ACT (PAIA) SCHEDULE OF FEES

(Act No. 2 of 2000) [Regulation 6]

A request for access to a record, as contemplated in Section 18(1) of the Act, must be made in the form of Form A – PAIA REQUEST FOR ACCESS TO RECORD.

FEE STRUCTURE

Fees chargeable for the records of Ugu District Municipality;

Α.	REPRODUCTION FEES	2021/2022	2022/2023	
1.	For every photocopy of an A4 Size page or part thereof	R1.08	R1.15	6.5%
2.	For every printed copy of an A4 size page or part thereof held on a computer in electronic or machine readable form		R0.81	6.5%
3.	For a copy in a computer readable form on;			
3.1	Compact Disc (CD)	R71.98	R76.66	6.5%
3.2	Digital Video Disk (DVD)	R71.98	R76.66	6.5%
4.				
4.1	For transcription of visual images for an A4 size page or part thereof	R39.58	R42.15	6.5%
4.2	For a copy of visual images	R113.94	R121.35	6.5%

5.				
5.1	For a transcription of an audio record, for an A4 size			
	page or part thereof	R22.78	R24.26	6.5%
5.2	For a copy of an audio record	R33.58	R35.76	6.5%
6.	The request fee payable by every requested, other than a personal requestor referred to in section 22(1) of the Act	R62.94	R67.03	6.5%
В.	ACCESS FEES			
	Access fees payable by a requester referred to in section 22(7) of the Act, unless exempted under section 22(8) of the Act			
1.	For every photocopy of an A4 Size page or part thereof		R1.15	6.5%
2.	For every printed copy of an A4 size page or part thereof held on a computer in electronic or machine readable form	R0.80	R0.85	6.5%
3.	For a copy in a computer readable form on;			
3.1	Compact Disc (CD)	R71.98	R76.66	6.5%
3.2	Digital Video Disk (DVD)	R71.98	R76.66	6.5%
4.				
4.1	For transcription of visual images for an A4 size page or part thereof	R39.58	R42.15	6.5%
4.2	For a copy of visual images	R107.93	R114.95	6.5%
5.				6.5%
5.1	For a transcription of an audio record, for an A4 size page or part thereof	R21.60	R23.00	
5.2	For a copy of an audio record	R59.60	R63.47	
6.	To search for the record for disclosure, excluding the	R27.89 per	R29.70 per	6.5%
	first hour, reasonably required time for such a search.	hour or part of an hour	hour or part of an hour	

COUNCIL'S TARIFF OF CHARGES FOR ATMOSPHERIC EMISSIONS LICENCE PROCESSING

- (a) All activities listed in terms of section 21 of the NEM-Air Quality Management Act (Act no. 39 of 2004) and Section 6 of Ugu District Municipality Air Quality Management by-law will be subject to the payment of an AEL processing fee.
- (b) The cost shall be calculated by using the AEL processing fee calculator which is prescribed by Ugu District Municipality with due consideration given to a myriad of factors.
- (c) The fee shall be implemented on all AEL applications submitted to the Air Quality Officer (AQO) for scrutiny and approval.

Atmospheric Emission Processing fees

	2021/2022	2022/2023
Application for new Atmospheric Emission License		R10 000.00 per listed activity
Application for Atmospheric Emission License Review		R10 000.00 per listed activity under

Application for Atmospheric Emission License Renewal	R5 000.00 per listed activity
Application for Atmospheric Emission License transfer	R 2 000.00

PROVINCIAL NOTICE 247 OF 2022

		transport		
4		Transport Province of KwaZulu-Natal		REGION: ALL
1)	Application Nun	nber: APP0136877	2)	Gazette Number: LGKZNG06-2022-MAY
3)	Applicant: M.J S ID NO. 54062654 Association: M.I		4)	Applicant Address: PO BOX 843 NAGINA 3604
5)	Existing Licence ID NO. NOT APP	Beneficial Holder: NOT APPLICABLE	6)	Existing Licence Holder Address: NOT APPLICABLE
7)	Type of applicat	ion: NEW OPERATING LICENCE	8)	Operating Licence Number: LKNKZN0151327
9)	Vehicle Type: M	NIBUS	10)	1 X 15 (SEATED) + 0 (STANDING)
11)	Region: NINGIZI	MU 2		
12.1	220BG9220BG50	0192407 - CORNER OF NGQWELE ROAD AND UKHOZI RO/	AD UMLAZ	I STATION - EMAWELENI.
	INTO UKHOZI RO	DAD LEFT INTO MANGOSUTHU HIGHWAY AND PROCEED	ró corne	NGQWELE ROAD LEFT INTO ROAD804 INTO ZIHLAHLA ROAD RIGHT R OF ROAD1202 AND MANGOSUTHU HIGHWAY (EZINDONGENI) OFF ND RETURN TO UMLAZI STATION ALONG OF THE ROUTES BELOW.
12.2	220BG9220BGA0	0192408 - CORNER OF NQWELE ROAD AND UKHOZI ROAD	O UMLAZI :	STATION - EMSHIYENI HOSPITAL.
	PROCEED TO C	ORNER OF ROAD NO 1202 AND MANGOSUTHU HIGHWAY (EZINDON	NG UKHOZI ROAD TURN LEFT INTO MANGOSUTHU HIGHWAY AND GENI) OFF LOAD AND LOADTURN LEFT INTO THE ROAD LEADING TC TO UMLAZI STATION ALONG ANY OF THE ROUTE BELOW.
12.3	220BG9220BG60	0192409 - CORNER OF NGQWELE ROAD AND UKHOZI ROA	AD UMLAZ	I STATION - EZIMBUZINI.
	INTO JOSAIH DL	AMINI ROAD, INTO ROAD NO 1102 LEFT INTO ROAD NO 11	03 RÍGHT 12 INTO O	NG NGQWELE ROAD RIGHT INTO MANGOSUTHU HIGHWAY LEFT INTO MANGOSUTHU HIGHWAY AND PROCEED TO EZINDONGENI LD SOUTH COAST ROAD TO REUNION STATION TO DROP OFF ND PROCEED TO EZIMBUZINI TAXI RANK.
12.4	220BG921004R0	0192410 - CORNER OF NQWELE ROAD AND UKHOZI ROAD	UMLAZI S	TATION - DURBAN (PINE STREET TAXI RANK).
	JOSIAH DLAMINI INTO SIQANDU F ROAD 1103 RIGH	I ROAD RIGHT INTO MPEVU ROAD LEFT INTO ROAD NO 10 ROAD AND RETURN ALONG SINQANDU INTO SOQALABA A	8075 AND	NG UKHOZI ROAD RIGHT INTO MANGOSUTHU HIGHWAY LEFT INTO RETURN LEFT TO MPEVU ROAD LEFT INTO SOQALABA AVENUE GHT INTO MPEVU ROAD RIGHT INTO ROAD NO1002 LEFT INTO OFF LOAD AND LOAD TURN INTO THE MARIGHT INTO WEST
12.5	220BG921004R0	0192411 - CORNER OF NGQWELE ROAD AND UKHOZI ROA	D UMLAZI	STATION - DURBAN (UNIVERSITY AVENUE TAXI RANK)
	EZINDONGENI C		AD WARW	NG NGQWELE ROAD LEFT INTO ROAD NO1204 AND PROCEED TO /ICK AVENUE, ALICE STREET RIGHT INTO GREY STREET, PINE ENUE TAXI RANK.
12.6	220BG92206LS0	0192412 - CORNER OF NGQWELE ROAD AND UKHOZI ROA	D UMLAZI	STATION? DURBAN (ALTERNATIVE).
	INTO ROAD 1403 HIGHWAY INTO	3, INTO ROAD 1203, RIGHT INTO ROAD NO 1204 AND PROC	EED TO E	NG NGQWELE ROAD LEFT INTO MANGOSUTHU HIGHWAY RIGHTR ZINDONGENI OFF LOAD AND LOAD LEFT INTO MANGOSUTHU AY TERRACE, RIGHT INTO SHEPTONE STREET, LEFT INTO PINE IN REVERSE.
12.7	220BG9220BGB0	0192413 - CORNER OF NQWELE ROAD AND UKHOZI ROAD	D UMLAZI :	STATION - DALTON ROAD TAXI RANK.
	INOT ROAD 1204 EZINDONGENI C SOUTH COAST F TO DALTON TAX	I, LEFT INTO ROAD 1203, INTO ROAD 1403, LÈFT INTO PHII IFF LOAD AND LOAD, LEFT INTO MANGOSUTHU HIGHWAY ROAD INTO EDWIN SWALES VC DRIVE, INTO UMBILO ROA	LA NÓWAN ' INTO M4(S D, GALE S	NG NGQWELE ROAD LEFT INTO MANGOSUTHU HIGHWAY, RIGHT IDWE ROAD, LEFT INTO MANGOSUTHU HIGHWAY AND PROCEED TC SOUTHERN FREEWAY) LEFT INTO EDWIN SWALES OFF RAMP, INTO TREET, MOORE ROAD, RIGHT INTO SYNEY ROAD/WILLIAMS ROAD DON ROAD, LEFT INTO MOORE ROAD INTO WILLAMS ROAD/SYDNEY
12.8	220BG92202JH0	0192415 - CORNER OF NQWELE ROAD AND UKHOZI ROAD	UMLAZI S	TATION - CLAIRWOOD.
		NER OF NGWELE ROAD AND UKHOZI ROAD (UMLAZI STAT COAD, RIGHT INTO SOUTH SPINAL ROAD PROCEED TO UN		NG NGQWELE ROAD INTO ROAD1103, RIGHT INTO SIMELANE ROAD
	INTO ROAD 1204 INTO PENDLEBU	AND PROCEED TO EZINDONGENI OFF LOAD AND LOAD.	INTO MAN	ROAD, RIGHT INTO ROAD NO1103, LEFT INTO ROAD NO 1103, LEFT GOSUTHU HIGHWAY, LEFT INTO OLD SOUTH COAST ROAD, LEFT WDEN ROAD, RIGHT IONTO MONCLAIR ROAD, RIGHT INTO WOOD
12.9	220BG9239BJZ0	0192416 - CORNER OF NQWELE ROAD AND UKHOZI ROAD	UMLAZI S	TATION - SOUTH COAST ROAD
	LEFT INTO MQA	NGALA ROAD, RIGHT INTO MAPHUTHA ROAD AND RETUR ND AND RETURN ALONG NAPHUTHA ROAD, RIGHT INTO M	n al'ong Abhuda f	NG NGQWELE ROAD INTO ROAD1103,RIGHT INTO MABHUDA ROAD, MAPHUTHA ROAD, LEFT INTO MQANGALA ROAD, RIGHT INTO ROAD, RIGHT INTO ROAD NO1103, LEFT INTO ROAD NO 1204 AND ILD SOUTH COAST ROAD, SOUTH COAST ROAD, RIGHT INTO

		transport Department: Transport Province of KwaZulu-Natal	GAZETTE LGKZNG06-2022-MAY REGION: ALL
12.11	FROM THE COR ROAD, RIGHT IN (EZINDONGENI) ROAD, LEFT INT COAST ROAD AI	TO UKHOZI ROAD, LEFT INTO MANGOSUTHÙ OFFLOAD AND LOAD, INTO MANGOSUTHU HI O LANSDOWNE ROAD, RIGHT INTO LERWICK UD RETURN ALONG THE SAME ROUTE.	KHOZI ROAD UMLAZI STATION– JACOBS. JMLAZI STATION) ALONG NGQWELE ROAD LEFT INTO ROAD NO804, INTO ZIHLAHLA HIGHWAY AND PROCEED TO CORNER OF ROAD NO1202 AND MANGOSUTHU HIGHWAY GHWAY, MI(SOUTHERN FREEWAY), HIMALAYAS ROAD OFF RAMP, RIGHT INTO DURANTA ROAD, LEFT INTO CHAMBERLAIN ROAD, LEFT INTO BLUFF ROAD, LEFT INTO SOUTH OASTS ROAD, RIGHT INTO HIMALAYAS ROAD AND CONTINUE AS PER ROUTE (A) ABOVE.
12.12	FROM THE COR PROCEED TO CO (WESTERN FREI	DRNER OF ROAD 1202 AND MANGOSUTHU HI EWAY), M13, LEFT INTO EDEN ROAD OFF RAM O SHEPSTONE ROAD, RIGHT INTO CROMPTO	KHOZI ROAD UMLAZI STATION- PINETOWN JMLAZI STATION) ALONG UKHOZI ROAD, LEFT INTO MAGOSUTHU HIGHWAY AND GHWAY(EZINDONGENI) OFF LOAD AND LOAD, MANGOSUTHU HIGHWAY, 12 FREEWAY, 18 P, RIGHT INTO STAPLETON ROAD, LEFT INTO OLD MAIN ROAD, RIGHT INTO ESCOM N ROAD, RIGHT INTO HILL STREET AND PROCEED TO TAXI RANK AND RETURN ALONG
12.13	FROM THE COR INTO JOSIAH DL OFFLOAD AND L AREA, DROPPIN SEACOW LAKE ALONG THE SAM	NER OF NGWELE ROAD AND UKHOZI ROAD (AMINI ROAD, INTO ROAD 1102, LEFT INTO RO. OAD PROCEED FROM MANGOSUTHU HIGHW G OFF PASSENGERS AND PICKING UP AT DE TO INANDA ROAD (M21) AT ROCHDALE PARK I ME ROUTE IN REVERSE. D PASSENGER MAY BE PICKED UP AT SPRING	KHOZI ROAD UMLAZI STATION, SPRINGFIELD PARK. JMLAZI STATION) ALONG NGQWELE ROAD, RIGHT INTO MANGOSUTHU HIGHWAY, LEFT AD 1103, RIGHT INTO MANGOSUTHU HIGHWAY AND PROCEED TO EZINDONGENI, AY INTO ANS ALONG №, RIGHT INTO INANDA ROAD (M21) TO SPRINGFIELD INDUSTERIAL SIGNATED TAXI STOPS AND TURN LEFT INTO SEACOW LAKE ROAD AND RETURN ALONG NTERSECTION TURN RIGHT INTO INANDA ROAD, LEFT ONTO № AND RETURN TO UMLAZI SFIELD PARK OR ALONG INANDA ROAD AND SEACOW LAKE ROAD OTHER THAN THOSE
12.14	FROM CORNER JASIAH DLAMINI INTO SINQANDU INTO ROAD 1103 M13, LEFT EDEN	OF NGQWELE ROAD ND UKHOZI ROAD (UML/ ROAD, RIGHT INTO MPEVU ROAD, LEFT INTO ROAD AND RETURN ALONG ISINQANDU ROA , RIGHT INTO MANGOSUTHU HIGHWAY AND F	UKHOZI ROAD UMLAZI STATION - ALTERNATIVE PINETOWN. IZI STATION) ALONG UKHOZI ROADRIGHT INTO MANGOSUTHU HIGHWAY, LEFT INTO D ROAD 108075 AND RETURN, LEFT INTO MPEVU ROAD, LEFT INTO SOQALABA AVENUE D INTO SOQALABA AVENUE, RIGHT INTO MPEVU ROAD, RIGHT INTO ROAD1002, LEFT ROCEED TO EZINDONGENI, OFFLOAD AND LOAD, N2 FREEWAY, R(WESTERN FREEWAY), ROAD, LEFT INTO OLD MAIN ROAD, LEFT INTO CROMPTON STREET, RIGHT INTO HILL NG THE SAME ROUTE IN REVERSE.
12.15	FROM THE COR PROCEED TO EZ ROAD, RIGHT IN ROAD, INTO OLI	NER OF NGWELE ROAD AND UKHOZI ROAD (I ZINDONGENI OFFLOAD AND LOAD. N2 FREEW TO ALBERT ROAD, LEFT INTO ALEXANDRA R	UKHOZI ROAD UMLAZI STATION - WESTMEAD (PINETOWN). JMLAZI STATION) ALONG NGQWELE ROAD INTO ROAD1103, LEFT INTO ROAD 1024 AND AY, N& (WESTERN FREEWAY), RIGHT INTO RICHMOND ROAD, LEFT INTO WESTMEAD DAD, LEFT INTO TRAFFORD ROAD, RIGHT INTO GILLITS ROAD, LEFT INTO RICHMOND ET, RIGHT INTO HILL STREET AND PROCEED TO TAXI RANK AND PROCEED TO TAXI RANK

		transport Department: Transport Province of KwaZulu-Natal		GAZETTE LGKZNG06-2022-MAY REGION: ALL
1)	Application Number: APP0136915		2)	Gazette Number: LGKZNG06-2022-MAY
3)	Applicant: ZEI ID NO. 2019/4203 Association: NO		4)	Applicant Address: KING SHAKA INTERNATIONAL AIRPORT LA MERCY 4399
5)	Existing Licence Holder: BARLOWORLD SOUTH AFRICA(PTY)LTD ID NO. 1946/021661/07		6)	Existing Licence Holder Address: P O BOX 1606 DURBAN 4000
7)	Type of application: NORMAL TRANSFER		8)	Operating Licence Number: LGKZN1305000240
9)	Vehicle Type: OT	THER	10)	1 X 7 (SEATED) + 0 (STANDING)
11)	Region: ETHEKV	VENI AND ILEMBE		
12.1		7 - CHARTER SERVICE AND THEIR PERSONAL EFFECTS. KA INTERNATIONAL AIRPORT TO PRE-ARRANGED COLLEC	TION PC	DINTS WITHIN THE PROVINCE OF KWAZULU NATAL.

		transport		GAZETTE	
9		Department: Transport		LGKZNG06-2022-MAY	
~	And a state of the	Province of KwaZulu-Natal		REGION: ALL	
1)	Application Nur	nber: APP0137270	2)	Gazette Number: LGKZNG06-2022-MAY	
3)	Applicant: NP M ID NO. 81031854 Association: ES		4)	Applicant Address: P O BOX 77574 EMPANGENI 3880	
5)	Existing Licenc ID NO. NOT APP	e Holder: NOT APPLICABLE PLICABLE	6)	Existing Licence Holder Address: NOT APPLICABLE	
7)	Type of applicat	tion: INCREASE IN CARRYING CAPACITY AND COV	8)	Operating Licence Number: LGKZN0703000704	
9)	Vehicle Type: M		10)	1 X 22 (SEATED) + 0 (STANDING)	
11)	Region: KING C				
12.1	2207YW2207W3	00050655 - ESIKHAWINI (MPEMBENI) TO RICHARDS BAY			
	DEPART ESIKHAWINI TAXI RANK, TURN RIGHT INTO MTHOMBONI ROAD, CARRY STRAIGHT ACROSS MDLEBE MPUMA ROBOTS ALONG 1887 TO MPEMBENI (LEXON TEA ROOM), TURN BACK ALONG 12887, STRAIGHT DOWN THE B10 (P106), PAST MADLANKALA, TURN RIGHT INTO R34 (JOHN ROSS PARKWAY), TURN LEFT INTO WEST CENTRAL ARTERIAL, CARRY STRAIGHT TO BULLION BOULEVARD, THEN LEFT INTO TAXI CITY RANK RICHARDSBAY ALONG THE SAME ROUTE.				
12.2	2207YW2207W300050647 - ESIKHAWINI TO RICHARDSBAY				
	DOWN THE B10	DEPART ESIKHAWINI TAXI RANK, TURN LEFT INTO MTHOMBONI ROAD, RIGHT INTO MDLEBE MPUMA (EAST), INTO MELONI (f106). CARRY STRAIGHT DOWN THE B10 (P106), PAST MADLANKALA, TURN RIGHT INTO R34 (JOHN ROSS PARKWAY), TURN LEFT WEST CENTRAL ARTERIAL CARRY STRAIGHT INTO BULLION BOULEVARD, THEN TURN LEFT INTO TAXI CITY RANK RICHARDSBAY, RETURN ALONG THE SAME ROUTE.			
12.3	2207YW2207XJ0	00050654 - ESIKHAWINI TO EMPANGENI LOT63			
	PARKWAY), STF	DEPART ESIKHAWINI RANK, TURN LEFT INTO MTHOMBONI ROAD, STRAIGHT INTO DI567, TURN RIGHT INTO N2, LEFT INTO R34 (JOHN ROSS PARKWAY), STRAIGHT INTO MAIN ROAD, OFF LOADING AT SPEEDY, TURN LEFT INTO PRESIDENT SWART AVENUE, OFF LOADING AT CENTRAL PARK, TOTAL GARAGE, TURN RIGHT INTO MAXWELL STREET, THEN LEFT INTO LOT63 TAXI RANK EMPANGENI AND RETURN ALONG THE SAME ROUTE.			
12.4	2207YW2207W3	00050648 - ESIKHAWINI TO RICHARDS BAY VIA ALTON			
	2. DEPART ESIKHAWINI RANK, LEFT INTO MTHOMBONI ROAD, RIGHT INTO MDLEBE MPUMA (EAST), INTO MELONI (P106), CARRY ON STRAIGHT DOWN THE B10 (P106), PAST MADLANKALA, TURN RIGHT INTO R34 (JOHN ROSS PARKWAY), TURN RIGHT INTO ALUMINA ALLEE,100 METRES AWAY FROM THE ROAD, OFF LOADING AT BUS STOP (MARINGINI),				
	DOLLAR DRIVE, ROUTE.	RETURN. STRAIGHT ACROSS ALUMINA ALLEE, OFF LOADING AT AMALGAMATED, ENGINE GARAGE, IKHWEZI DEPORT BELL, SHELL GARAGE, ZCBF, DOLLAR DRIVE, TURN RIGHT AND LEFT INTO BULLION BOULEVARD AND TURN LEFT INTO TAXI RANK RICHARDSBAY, AND RETURN ALONG THE SAME ROUTE.			
12.5	2207YW2207XJ0	2207YW2207XJ00050650 - ESIKHAWINI TO EMPANGENI RAIL			
	DEPART ESIKHAWINI RANK, TURN LEFT INTO MTHOMBONI ROAD, CARRY STRAIGHT INTO DI567, TURN RIGHT INTO N2 (FREEWAY), TURN LEFT INTO R34 (JOHN ROSS PARKWAY), STRAIGHT INTO TANNER ROAD, OFF LOADING AT KENTUCKY, POST OFFICE, EMRICMOTORS AND TURN LEFT INTO B RANK, OFF LOADING THEN TURN INTO MAIN ROAD, TURN LEFT AND RIGHT GRANTHAM HIGHWAY, BACK INTO B4, TURN RIGHT INTO MAXWELL STREET, THEN LEFT INTO LOT63 TAXI RANK, TURN RIGHT INTO N2 (NGOYA X ROADS) STRAIGHT TO EMPANGNI CIRCLE, LEFT INTO TANNER ROAD, THEN RIGHT INTO B-RANK, TURN RIGHT INTO TANNER ROAD, TURN LEFT INTO MAXWELL STREET, LEFT INTO LOT63, TAXI RANK EMPANGENI AND RETURN ALONG THE SAME ROUTE.				
12.6	2207YW2207XJ0	2207YW2207XJ00050657 - ESIKHAWINI (PORT DUNFORD) TO EMPANGENI			
	STRAIGHT TO M MADLANKAL, TU MOTORS, LEFT INTO LOT 63 TA	DEPART ESIKHAWINI RANK TO PORT DUNFORD, ALONG D37 TO KWAMOLI TEA ROOM AND TURN BACK ALONG D37, TURN LEFT INTO D1597, STRAIGHT TO MASONGO X ROADS, TURN LEFT INTO MDLEBE MPUMA, RIGHT INTO MELONI (P106), CARRY STRAIGHT DOWNTHE B10 (P106), PAST MADLANKAL, TURN LEFT INTO R34 (JOHN ROSS PARKWAY), TURN LEFT INTO TANNER ROAD, OFFLOADING AT KENTUCKY, POST OFFICE, EMRIC MOTORS, LEFT INTO B-RANK, BACK INTO MAIN ROAD, LEFT AND RIGHT INTO GRANTAM HIGHWAY, TURN RIGHT INTO MAXWELL STREET, THEN LEFT INTO LOT 63 TAXI RANK EMPANGNI, AND RETURN ALONG THE SAME ROUTE.			
12.7	2207YW21004R1	10050659 - ESIKHAWINI TO DURBAN			
	DEPART ESIKHAWINI RANK, CARRY STRAIGHT INTO DI567, TURN LEFT INTO N2 FREEWAY, CARRY ON STRAIGHT AND TURN RIGHT INTO ARGYLE ROAD, TURN LEFT INTO UMGENI ROAD, TURN RIGHT INTO LEOPOLD STREET, OFF LOADING AT DURBAN STATION, CARRY STRAIGHT TO MARKET STREET, OFF LOADING AT BEREA NEW MARKET DURBAN, RETURN ALONG THE SAME ROUTE.				

		transport Department: Transport Province of KwaZulu-Natal		GAZETTE LGKZNG06-2022-MAY REGION: ALL
1)	Application Num	nber: APP0137623	2)	Gazette Number: LGKZNG06-2022-MAY
3)	Applicant: ZEI ID NO. 2019/4203 Association: NO		4)	Applicant Address: KING SHAKA INTERNATIONAL AIRPORT LA MERCY 4399
5)	Existing Licence Holder: BARLOWORLD SOUTH AFRICA(PTY)LTD ID NO. 1946/021661/07		6)	Existing Licence Holder Address: P O BOX 1606 DURBAN 4000
7)	Type of applicat	ion: NORMAL TRANSFER	8)	Operating Licence Number: LGKZN1305000006
9)	Vehicle Type: OT	THER	10)	1 X 4 (SEATED) + 0 (STANDING)
11)	Region: ETHEK	VENI AND ILEMBE		
12.1	CHARTER SERVICE AND THEIR PERSONAL EFFECTS FROM KING SHAKA AIRPORT TO PRE-ARRANGE PICK UP POINTS WITHIN THE REPUBLIC OF SOUTH AFRICA AND RETURN			

		transport Department: Transport Province of KwaZulu-Natal		GAZETTE LGKZNG06-2022-MAY REGION: ALL
1)	Application Nun	nber: APP0138367	2)	Gazette Number: LGKZNG06-2022-MAY
3)	Applicant: H XA ID NO. 76072853 Association: NC	329087	4)	Applicant Address: RIDGE PRIMARY SCHOOL P 0 BOX 510 UNERBERG 3257
5)	Existing Licence ID NO. NOT APF	• Holder: NOT APPLICABLE •LICABLE	6)	Existing Licence Holder Address: NOT APPLICABLE
7)	Type of applicat	ion: NEW OPERATING LICENCE	8)	Operating Licence Number: NOTAVAILABLE
9)	Vehicle Type: M	DIBUS	10)	1 X 22 (SEATED) + 0 (STANDING)
11)	Region: UMGUN	IGUNDLOVU		
12.1	KZPRERC2865679 - SCHOLARS AND THEIR PERSONAL EFFECTS: RIDGE AT IMPENDLE LOCATION TO CELANI PRIMARY SCHOOL WHEN I GET OUT OF MY HOME RIDGE AT IMPENDLE LOCATION I GO DOWN AND I TAKE RIGHT AND GO TO PICK-UPI CHILD AT HOUSE NUMBER 120566 AND I GO DOWN AND I TAKE LEFT AND PICK-UP1 CHILD AT HOUSE NUMBER 1320676, THEN I CROSS THE BRIDGE AND GO UP AND PICK-UP1 CHILD AT HOUSE NUMBER 120577 AND I TAKE THE CURVE AND I CROSS ON THE BRIDGE AND I GO UP TO PICK-UP3 CHILDREN AT HOUSE NUMBER 120180, 120113 AND 12034, I GO DOWN AND UP TO BIG ROAD OF MKHOMAZANE AND I PICK-UP2 CHILDREN AT HOUSE NUMBER 1202491 AND I TAKE LEFT AND I GO DOWN TO CROSS THE BIG BRIDGE OF MKHOMAZANE AND I TAKE LEFT AND I GO STRAIGHT TO NTWASAHLONO LOCATION THEN I TAKI LEFT AND I GO UP AND I PICK-UP1 CHILD AT HOUSE NUMBER 120466 AND I TAKE LEFT AND I GO STRAIGHT TO RTWASAHLONO LOCATION THEN I TAKI LEFT AND I GO UP AND I PICK-UP1 CHILD AT HOUSE NUMBER 120466 AND I TAKE SMALL ROAD ON MY RIGHT HAND SIDE AND I TAKE4 CHILDREN AND 1 CHILD AT HOUSE NUMBER 120111, 120689, 120810 AND 120821. I TURN BACK AND I TAKE LEFT AND I GO STRAIGHT TO CELANI PRIMARY SCHOOL, I DROP THE CHILDREN THAT I HAVE TAKEN FROM NTWASAHLOBO, I GOT THOSE I HAVE TAKEN THEM TO MKHOMAZANE AND I DOP THEM TO SIMINZA HIGH SCHOOL AND I GO BACK TO KWATHUNZI, I TAKE SMALL ROAD AT THE LEFT THEN I PICK-UP2 CHILDREN AT HOUSE NUMBER 120480 AND 120790 AND I GO UP AND PICK-UP4 CHILDREN AND AT HOUSE NUMBER 120792, 120722, 120523 AND 120533 THEN I TAKE LEFT TO GO BACK TO SIMINZA HIGH SCHOOL AND ON MY WAY BACK TO SIMINZA HIGH SCHOOL. I TAKE LEFT TO CLEARANCE AND I 10KE THEM TO HEM TO SIMINZA HIGH SCHOOL AND GO STRAIGHT TO SIMINZA HIGH SCHOOL. I DROP THE SCHILD CHILD AT HOWSE THEM TO KWATHUNZI AND I TAKE FROM TAKING LEFT AND GO TO CELANI PRIMARY SCHOOL, TO DROP THE CHILD THAT I HAVE TAKEN THEM TO CLEARANCE.			

		transport		GAZETTE
9		Department: Transport		LGKZNG06-2022-MAY
~		Province of KwaZulu-Natal		REGION: ALL
1)	Application Nur	nber: APP0138450	2)	Gazette Number: LGKZNG06-2022-MAY
3)	Applicant: MB M ID NO. 71091458 Association: KV		4)	Applicant Address: 100 DODDINGTON CRESCENT MONT CLAIR KWAZULU-NATAL
5)	Existing Licence ID NO. NOT APP	e Holder: NOT APPLICABLE PLICABLE	6)	4004 Existing Licence Holder Address: NOT APPLICABLE
7)	Type of applicat	tion: NEW OPERATING LICENCE	8)	Operating Licence Number: LGKZN1203000722
9)	Vehicle Type: M	INIBUS	10)	1 X 15 (SEATED) + 0 (STANDING)
11)	Region: NINGIZ	MU 2		
12.1	2206QB21004R0	0049767 - UMLAZI SECTION Z TO DURBAN METRO		
	RIGHT INTO 107 INTO MR60, RIG	159, RIGHT INTO SOUTH SPINAL ROAD, TURN INTO (MR60),	UMBUM	AD 2474 AND RETURN ALONG ROAD 2456, RIGHT INTO ROAD 2403, 3ULU ROAD TO Y SECTION PHILANI AREA AND RETURN, TURN LEFT T INTO MAYIBUYE DRIVE, TURN LEFT INTO GUM TREE CRESCENT,
12.2	2206QB21004R0	0049768 - UMLAZI SECTION Z TO DURBAN METRO		
		LEFT JOIN UMDLEBE ROAD, RIGHT INTO ROAD 1603 INTO R		INTO ROAD1603, TURN RIGHT INTO UMDLEBE ROAD, RIGHT INTO 33, 1702, UNIT 17, TURN RIGHT, JOIN MANGOSUTHU HIGHWAY AND
12.3	FROM Z RANK, J	TO NGWENYA GROVE, TURN RIGHT INTO BOYI SIMELANE A	URN RIG VENUE,	SHT INTO DINIZULU GROVE, TURN RIGHT INTO BHUBESI PLACE AA, LEFT INTO MUGABE ROAD, LEFT INTO SOUTH SPINAL ROAD AND
12.4	2206QB21004R0	0049766 - UMLAZI SECTION Z TO DURBAN METRO		
	SECTION, SOUT	E LN, TURN RIGHT INTO MAFUKUZELA STREET, TURN LEFT	ITO SHA INTO MS	AA AND RETURN RIGHT INTO SOUTH SPINAL ROAD TO CC KA CIRCLE (BB). TURN RIGHT INTO BHAMBATHA STREET, TURN QHOBOZA CRESCENT, TURN LEFT INTO MNYANDU ROAD, TURN LEFT INTO SOUTH SPINAL ROAD AND PROCEED AND PROCEED AS
12.5	2206QB21004R0	0049769 - UMLAZI SECTION Z TO DURBAN METRO		
	ROAD, TURN RI TURN LEFT INT JOIN M4 FREEW	GHT INTO ROAD 2403, INTO MAYIBUYE STREET, TURN LEFT D ROAD 421 AND JOIN MANGOSUTHU HIGHWAY, V ROBOT, I	INTO PH PASS EZ N LEFT I	ENZANGAKHONA CLOSE AND RETURN RIGHT INTO SOUTH SPINAL HAMBILI ROAD, P SECTION, TURN RIGHT INTO MAYIBUYE DRIVE, IMBUZINI, PASS MSHIYENI HOSPITAL, PASS REUNION, JOIN 100, NTO FIELD STREET, TURN LEFT INTO PINE STREET, ALONG N REVERSE.
	ROAD, RIGHT IN INTO SARNIA RO	ITOMANGOSUTHU HIGHWAY TO SOUTH COAST ROAD PASS	WEMA,	GHT INTO ROAD1603, INTOEPHRAIM MDALA INTO MAPHUMULO MOBENI, CLAIRWOOD, LEFT INTO EDWIN SWALES VCDRIVE RIGHT RWICK AVENUE, RIGHT INTO ALICE STREET, RIGHT INTO MARKET
				ING LEFT INTO EZIMBUZINI TAXI RANK OR PROCEED JOINING OLD OSI ALBERTLUTHULI FREEWAY AND PROCEED TO RANK101/50.
	HIGHWAY INTO		BERT LU	SPITAL AND TURNING LEFT INTO AN ONRAMP TO MANGOSUTHU ITHULI FREEWAY). LEFT INTO MOORE ROAD OFF RAMP INTO ROCEED TO RANKI01/50 ON MARKET ROAD.
	ALTERNATIVE			
	ROAD, INTO LEO		E STREE	RACE, RIGHT INTO STANGER STREET, LEFT INTO ORDNANCE ET, RIGHT INTO MARKET ROAD AND PROCEED TO RANK01/50 ON SE.
				T INTO ALICE STREET, RIGHT INTO GREYSTREET, RIGHT INTO ANK101 AND RETURN SUBSTANTIALLY ALONG THE SAME ROUTE IN

ð		transport		GAZETTE
Ľ		Transport Province of KwaZulu-Natal		REGION: ALL
1)	Application Nun	nber: APP0138562	2)	Gazette Number: LGKZNG06-2022-MAY
3)	Applicant: M Mk ID NO. 76082952 Association: CH		4)	Applicant Address: 51 SEVERN DRIVE WESTVILLE KWA-ZULU NATAL 3630
5)	Existing Licence ID NO. NOT APF	Holder: NOT APPLICABLE	6)	Existing Licence Holder Address: NOT APPLICABLE
7)	Type of applicat	ion: NEW OPERATING LICENCE	8)	Operating Licence Number: NOTAVAILABLE
9)	Vehicle Type: M	INIBUS	10)	1 X 15 (SEATED) + 0 (STANDING)
11)	Region: DURBA	N CENTRAL		
12.1	21004R21004R00	0047433 - CHESTERVILLE TO DURBAN		
	FROM CHESTER	VILLE TOWNSHIP, CHESTERVILLE EXTENSION 1&2 TO D	URBAN (TO	MATOHALL TAXI RANK).
	INWARD ROUTE	:		
	FROM CHESTERVILLE, CHESTERVILLE EXTENSION 2, TURN INTO INGWENYA ROAD, INTO DENIS SHEPSTONE ROAD, INTO CHESTERVILLE EXTENSIO 1, RETURN ALONG DENI SHEPTONE ROAD, TURN RIGHT INTO BOOTH ROAD, LEFT TO BELLAIR ROAD RIGHT INTO UMBILO RIGHT INTO FRANCOIS ROAD, TURN LEFT INTO UMBILO ROAD, TURN RIGHT INTO BEREA ROAD (LEFT INTO WARWICK AVENUE, RIGHT INTO ALICE STREET, RIGHT INTO SOLDIERS' WAY, RIGHT INTO PINE STREET) OR{ LEFT INTO WEST STREET, TURN LEFT INTO ALIWAL STREET, TURN LEFT INTO PINE STREET) TURN RIGHT INTO RUSSELL STREET, TURN LEFT INTO LEOPOLD STREET, LEFT INTO MARKET ROAD RIGHT INTO SERVICE ROAD BEHIND THE ENGLISH MARKET, TO TOMATO HALL TAXI RANK AND RETURN AS FOLLOWS.			
	RETURN.			
	FROM WARWICK AVENUE (TOMATO HALL TAXI RANK) TURN LEFT INTO WEST STREET, TURN RIGHT INTO SYDNEY ROAD, TURN RIGHT INTO FRANCO ROAD, LEFT INTO BELLAIR ROAD RIGHT INTO BOOTH ROAD, TURN LEFT INTO DENIS SHEPSTONE INTO CHESTERVILLE EXTENSION AND RETURN ALONG DENIS SHEPSTONE ROAD, INTO NGWENYA ROAD, TURN LEFT INTO A ROAD LEADING TO CHESTERVILLE EXTENSION2 AND PROCEED TO CHESTERVILLE TOWNSHIP.			
	NB: NO PASSEN	GERS TO BE PICKED ALONG WEST STREET.		
12.2	ROUTE 1B FROM CHERSTERVILLE EXTENSION 2, TURN INTO NGWENYA ROAD, INTO DENIS SHEPSTONE ROAD, INTO CHESTERVILLE EXTENSIONI, RETURN ALONG DENNIS SHEPSTONE ROAD, TURN RIGHT INTO BOOTH ROAD, LEFT INTO BELLAIR ROAD RIGHT INTO UMBILO ROAD RIGHT INTO FRANCOIS ROAD, TURN LEFT INTO UMBILO ROAD, TURN RIGHT INTO BEREA ROAD (LEFT INTO BELLAIR ROAD RIGHT INTO ALICE STREET, RIGHT INTO SOLDIER WAY, RIGHT INTO PINE STREET. OR (LEFT INTO WEST STREET, TURN LEFT INTO ALIWAL STREET, TURN LEFT INTO PINE STREET, TURN RIGHT INTO RUSSELL STREET, TURN LEFT INTO LEOPOLD, LEFT INTO MARKET ROAD, RIGHT INTO SERVICE ROAD BEHIND THE ENGLISH MARKET T TOMATO HALL TAXI AND RETURN. FROM WARWICK AVENUE (TOMATO HALL TAXI RANK) TURN LEFT INTO WEST STREET, TURN RIGHT INTO SYDNEY ROAD, TURN RIGHT INTO FRANCOIS			ELLAIR ROAD RIGHT INTO UMBILO ROAD RIGHT INTO FRANCOIS O WARWICK AVENUE RIGHT INTO ALICE STREET, RIGHT INTO TI NTO ALIWAL STREET, TURN LEFT INTO PINE STREET), TURN AD, RIGHT INTO SERVICE ROAD BEHIND THE ENGLISH MARKET TO ET, TURN RIGHT INTO SYDNEY ROAD, TURN RIGHT INTO FRANCOIS NIS SHEPSTONE, INTO CHESTERVILLE EXTENSION AND RETURN
	CHESTERVILLE	TOWNSHIP.	A ROAD LEA	DING TO CHESTERVILLE EXTENSION2 AND PROCEED TO
12.3		GERS TO BE PICKED ALONG WEST STREET 161070 - DURBAN TO DURBAN WESTVILLE UNIVERSITY		
	INWARD JOURN FROM WILLS RC TURN LEFT INTC RESIDENTIAL AF RAMP, TURN RIC	EY: DAD TAXI RANK, TURN LEFT INTO WARWICK AVENUE, TU) JAN SMUTS HIGHWAY OFF RAMP, TURN RIGHT INTO J REA, RETURN ALONG FORTY FIFTH ROAD, TURN LEFT I	JRN LEFT IN AN SMUTS H NTO JAN SM	TO CANONGATE ROAD, PROCEED INTO IS WESTBOUND HIGHWAY, HIGHWAY TURN LEFT INTO FORTY FIFTH ROAD VIA ETHEMBENI IUTS HIGHWAY, TURN LEFT INTO LEFT INTO UNIVERSITY ROAD OFF F DURBAN WESTVILLE CAMPUS, FROM DURBAN WESTVILLE
	OUTWARD JOURNEY: FROM UNIVERSITY OF DURBAN WESTVILLE CAMPUS ALONG UNIVERSITY ROAD, TURN LEFT AND ON RAMP INTO JAN SMUTS HIGHWAY, TURN RIGHT INTO FORTY FIFTH ROAD VIA ETHEMBENI RESIDENTIA AREA, AND RETURN ALONGFORTY FIFTH ROAD, TURN RIGHT INTO JAN SMUTS HIGHWAY, TURN INTO SHIGHWAY ON RAMP, JOIN NE ASTBOUND HIGHWAY, OLD DUTCH ROAD, INTO ALICE STREET, TURN RIGHT INTO SHOLDERS WAY INTO GARDINER STREET, TURN LEFT INTO COMMERCIAL ROAD, TURN RIGHT INTO WALNUT ROAD, TURN RIGHT INTO PINE STREET VIA PINE STREET TAXI RANK, PROCEED ALONG PINE STREET TURN RIGHT INTO RUSSELL STREET, TURN LEFT INTO LEOPOLD STREET, TURN RIGHT INTO THE FEEDER ROAD LEADING TO WARWICK AVENUE (TOMATO HALL TAXI RANK).			
12.4	2206P92206P900	047454 - CHESTERVILLE TO DURBAN		
	4 2206P92206P900047454 - CHESTERVILLE TO DURBAN INWARD JOURNEY FROM CHERVILLE EXTENSION 3 TO CHESTERVILLE TOWNSHIP ALONG MAHLATHI ROAD INTO NETLLETON ROAD, INTO WIGGINS ROPAD, TURN RIGHT INTO WIGGINS ROAD, LEFT INTO BELLAIR ROAD, INTO JAN SMUTS HIGHWAY, TURN LEFT INTO BRICKFIELD ROAD, TURN LEFT INTO N3 TURN LEFT INTO BEREA ROAD NORTH, PROCEED TO OLD DUTCH ROAD, INTO ALICE STREET (RIGHT INTO MARKET ROAD OR RIGHT INTO A SRVICE ROAD BEHIND ENGLISH MARKET) INTO TOMATO HALL TAXI RANK AND RETURN AS FOLLOWS: FROM TOMATO HALL TAXI RANK INTO WARWI AVENUE, TURN LEFT INTO CANONGATE ROAD, PROCEED THE WESTERN FREEWAY (N8), WESTBOUND, TURN LEFT INTO BRICKFIELD ROAD OFF-RAN TURN LEFT INTO BRICKFIELD, TURN RIGHT INTO JAN SMUTS HIGHWAY, TURN LEFT INTO BRICKFIELD ROAD OFF-RAN TURN LEFT INTO BRICKFIELD, ALONG MAHLATHI TO CHESTERVILLE TOWNSHIP AND TO CHESERVILLE EXTENSIONS TAXI RANK.			

		transport	GAZETTE
- 54		Department:	LGKZNG06-2022-MAY
4		Transport Province of KwaZulu-Natal	REGION: ALL
12.5		00047450 - GENERAL CONDITIONS:	
12.5	1. ON THE INWA PASSENGERS IN STREET, RUSSE SUBJECT TO AC JOURNEY NO AC JOURNEY NO AC UNTIL REACHIN PASSENGERS IN ENTRY OR RADE DENTRY OR RADE PERMITTED. A C TAXIS THAT CAI DESIGNATED H IN PARTICULAR OF A ROUTE IS SHOULD IT TRA INCORRECT OR BE RETURNED LIABILITY INSUF	RD JOURNEY TO TOMATO HALL TAXI RANI AAY BE SET DOWN IN THE CBD (TAKE CBD EL STREET, LEOPOLD STREET, SYDNEY RC GREEMENT WITH AFFECTED TAXI ASSOCIA ASSENGERS MAY BE PICKED UP ALONG W G BELLAIR ROAD AND ON THE RETURN JO AAY ONLY BE PICKED OR SET DOWN AT DI KING ON PRIVATE PROPERTY IS NOT PERI HE BOARD. 6. WITHOUT HAVING ENTERED D BY SECTION 88(2) (B) OF ACT 22 OF 2000, COPY OF SUCH AGREEMENT MUST BE SUF N BE ACCOMODATED IN THE DEMARCATEI OLDING AREAS. 8. RANK PERMITS OR LETT MAJORTOWNS AND CITIES AND IN PARTIC SUBJECT TO THE CONDITION THAT IT HAS NSPIRE THAT THE ROUTE OR PORTION TH FALSE INFORMATION SUPPLIED TO THE BOARD CORRECTION.10. THE RANCE	K NO PASSENGERS MAY BE PICKED UP IN THE CBD AND ON THE RETURN JOURNEY NO BEING BEREA STREET, ALICE STREET, SOLDIERS WAY, PINE STREET, WEST STREET, ALIWA DAD, UMBILO ROAD, PRAUCOIS AND LIKEY. PICKING UP OF PASSENGERS EN ROUTE IS TION AS CONTEMPLATED BY SECTION88(2) (6) OF ACT 22 OF 2000.3. ON FORWARD IGGINS ROAD FROM THE CORNER OF WIGGINS AND NEW DUNBAR ROADS (EGGUMENI) URNEY NO PASSENGERS MAY BE SET DOWN ON THE SAME STRECH OFROAD.4. ESIGNATED TAXI STOPS OR TAXI RANK AND BUS RANK OR BUS STOPS MAY NOT BE USEID. INTTO AN AGREEMENT WITH OTHER OPERATORS ON A COMMON ROUTE, AS THE PICKING UP OR SETTING DOWN OF FASSENGERS ON SUCH ROUTE IS NOT PLIED TO THE BOARD.7. AT RANKS, WHETHER ON STREET OR OFF STREET, ONLY THE 2 AREA MAY OCCUPY THE RANK, EXCESS VEHICLES MUST HOLD ELSEWHERE AT ERS OF AUTHORITY MUST BE PRODUCED INRESPECT OF ALL RANKS IN MUNICIPAL AREAS, JULAR INTER-PROVINCIAL DESTINATIONS9. THE ALLOCATION OF ANY ROUTE OR PORTION BEEN APPROVED AND ALLOCATED IN GOOD FAITH AND THAT SUCH ROUTE WILL BE INVALI ERE OF WILL, OR HAS CAUSED CONFLICT DUE TO IT HAVING BEEN APPROVED BASED ON IOARD OR AS ARESULT OF AN ERROR. IN SUCH INSTANCE THE OPERATING LICENCE MUST VEHICLE MUST BE COVERED BY MOTOR VEHICLE INSURANCE ASWELL AS PERSONAL
12.6	KZPRERC27186	79 - CHESTERVILLE TO PINETOWN.	
		RVILLE RANK RIGHT INTO SPINE ROAD LEF FT TO MOODIE STREET, RIGHT TO HILL STI	T INTO N3, LEFT INTO M13, RIGHT EDEN ROAD, RIGHT STAPLETON ROAD, LEFT TO OLD REET TAXI RANK AND RETURN.
12.7	KZPRERC27187	28 - CHESTERVILLE RANK TO WESTVILLE V	ARSITY COLLEGE.
	FROM CHESTER VARSITY COLLE		NNONGATE ROAD TO NO TURN TO ST JAMES AVENUE, TURN LEFT TO LINK ROAD TO
	RETURN ROUTE	Ξ:	
	RANK.		18 TO OLD DUTCH ROAD, RIGHT TO MARKET ROAD TO SERVICES ROAD TO CHESTERVILLE
12.8	KZPRERC27187	77 - DURBAN TO DURBAN WESTVILLE UNIV	ERSITY
	INWARD JOURN	IEY.	
	LEFT TO JAN SM AREA, RETURN	JUTS HIGHWAY OFF-RAMP, TURN RIGHT IN	AVENUE, TURN LEFT TO CANNONGATE ROAD PROCEED TO 13 WESTBOUND HIGHWAY, TURN ITO JAN SMUTS HIGHWAY, TURN LEFT TO FORT FIFTH ROAD VIA ETHEMBENI RESIDENTIAL TO JAN SMUTS HIGHWAY, TURN LEFT INTO UNIVERSITY ROAD OFF-RAMP, TURN RIGHT INT(- DURBAN WESTVILLE CAMPUS.
	OUTARD JOURN	NEY:	
	RIGHT INTO FOI HIGHWAY, TURI SOLDIERS WAY VIA PINE STREE	RTY FIFTH ROAD VIA ETHEMBENI RESIDEN N LEFT INTO № HIGHWAY ON RAMP, JOIN N INTO GARDINER STREET, TURN LEFT INTO	LONG UNIVERISTY ROAD, TURN LEFT AND ON RAMP INTO JAN SMUTS HIGHWAY, TURN TIAL AREA AND RETURN ALONG FORTY FIFTH ROAD, TURN RIGHT INTO JAN SMUTS B EASTBOUND HIGHWAY, OLD DUTCH ROAD, INTO ALICE STREET, TURN RIGHT INTO OLD O COMMERCIAL ROAD, TURN RIGHT INTO WALNUT ROAD, TURN RIGHT INTO PINE STREET ET, TURN RIGHT INTO RUSSEL STREET, TURN LEFT INTO LEOPOLD STREET, TURN RIGHT DMATO HALL TAXI RANK).
12.9	KZPRERC27188	26 - PAVILION TO PINETOWN.	
	ROAD, LEFT TO	MOODIE STREET, RIGHT TO HILL STREET	N8, LEFT M13 RIGHT TO EDEN ROAD, RIGHT TO STAPLETON ROAD, LEFT TO OLD MAIN ID LEFT INTO HILL STREET TAXI RANK AND RETURN.
12.10	KZPRERC27188	75 - DURBAN TO WESTVILLE WESTWOOD (ENTRE.
	TURN LEFT TO	JAN SMUTS HIGHWAY OFF-RAMP, TURN RI	N RIGHT INTO WARWICK AVENUE, TURN LEFT INTO CANNONGATE ROAD, PROCEED TO 3 , GHT INTO JAN SMUTS HIGHWAY PROCEED TO M3 AND TURN LEFT INTO ESSEX TERRACE, ITT RAMDALE ROAD AND PROCEED ITO NEW WESTWOOD SHOPPING CENTRE AND RETURN

1		transport		GAZETTE
2		Department:		
4		Transport Province of KwaZulu-Natal		REGION: ALL
	SAMO SAMO			
1)		mber: APP0138563	2)	Gazette Number: LGKZNG06-2022-MAY
3)	Applicant: M MI ID NO. 7608295 Association: CF		4)	Applicant Address: 51 SEVERN DRIVE WESTVILLE KWA-ZULU NATAL 3630
5)	Existing Licenc ID NO. NOT APP	e Holder: NOT APPLICABLE PLICABLE	6)	Existing Licence Holder Address: NOT APPLICABLE
7)	Type of applica	tion: NEW OPERATING LICENCE	8)	Operating Licence Number: NOTAVAILABLE
9)	Vehicle Type: M	IINIBUS	10)	1 X 15 (SEATED) + 0 (STANDING)
11)	Region: DURBA	AN CENTRAL		
12.1	21004R21004R0	00047433 - CHESTERVILLE TO DURBAN		
	FROM CHESTER	RVILLE TOWNSHIP, CHESTERVILLE EXTENSION 1&2	TO DURBAN (TO	MATOHALL TAXI RANK).
	INWARD ROUTE	Ξ:		
	FROM CHESTERVILLE, CHESTERVILLE EXTENSION 2, TURN INTO INGWENYA ROAD, INTO DENIS SHEPSTONE ROAD, INTO CHESTERVILLE EXTENSIO 1, RETURN ALONG DENI SHEPTONE ROAD, TURN RIGHT INTO BOOTH ROAD, LEFT TO BELLAIR ROAD RIGHT INTO UMBILO RIGHT INTO FRANCOIS ROAD, TURN LEFT INTO UMBILO ROAD, TURN RIGHT INTO BEREA ROAD (LEFT INTO WARWICK AVENUE, RIGHT INTO ALICE STREET, RIGHT INTO SOLDIERS' WAY, RIGHT INTO PINE STREET) OR{ LEFT INTO WEST STREET, TURN LEFT INTO ALIWAL STREET, TURN LEFT INTO PINE STREET) TURN RIGHT INTO RUSSELL STREET, TURN LEFT INTO LEOPOLD STREET, LEFT INTO MARKET ROAD RIGHT INTO SERVICE ROAD BEHIND THE ENGLISH MARKET, TO TOMATO HALL TAXI RANK AND RETURN AS FOLLOWS.			
	RETURN.			
	FROM WARWICK AVENUE (TOMATO HALL TAXI RANK) TURN LEFT INTO WEST STREET, TURN RIGHT INTO SYDNEY ROAD, TURN RIGHT INTO FRANCO ROAD, LEFT INTO BELLAIR ROAD RIGHT INTO BOOTH ROAD, TURN LEFT INTO DENIS SHEPSTONE INTO CHESTERVILLE EXTENSION AND RETURN ALONG DENIS SHEPSTONE ROAD, INTO NGWENYA ROAD, TURN LEFT INTO A ROAD LEADING TO CHESTERVILLE EXTENSION2 AND PROCEED TO CHESTERVILLE TOWNSHIP.			
	NB: NO PASSEN	NGERS TO BE PICKED ALONG WEST STREET.		
12.2	21004R21004R0	00047449 - DURBAN TO WESTVILLE PRISON.		
		NEY: FROM UNIVERSITY AVENUE TAXI RANK INTO W DFF-RAMP INTO SPINE ROAD RIGHT INTO SPINE RO		E LEFT INTO CANONGATE ROAD INTO THE WESTERN FREEWAY (8), EADING TO THE WESTVILLE PRISON TAXI RANK.
	RETURN.			
		ROAD, RIGHT INTO SERVICE STATION ROAD BEHIN		ERN FREEWAY (N8)EASTBOUND, INTO OLD DUTCH ROAD, RIGHT WARKET, RIGHT INTO AGAIN INTO SERVICE ROAD INTO UNIVERSITY
	CONDITION SPECIFIC TO ROUTE 4 IN TERM OF SECTION 25(1)(C) THE PERMITS OF MEMBERS OF CHASTERVILLE WESTVILLE TAXI ASSOCIATION WHO ARE PERMITTED TO OPERATE THE DURBAN PAVILLION/WESTVILLE PRISON ROUTE AS AT20/11/2003 ARE AMENDED AS FOLLOWS: 2.1 THE ROUTE TO BE USED IS THAT AS GIVEN AS PER THE RECOMMENDATION OF ETHEKWINI MUNICIPALITY AND 2.2 THAT NO PICKING UP OR DROPPING AT THE PAVILLION SHOPPING CENTRE OR ON SPINE ROAD,IS PERMITTED UNTIL SUCH TIME AS THE ASSOCIATION IS AUTHORIZED TO RANK ON THE PAVILLION PROPERTY BY THE OWNER OF THE FAVILION COMPLEX.			
		SSOCIATION UTILIZES THE UNIVERSITY AVENUE TA	AXI	
	WHEN THE E AS REGARDS	DECISION IS REVIEWABLE BY THE BOARD AT THE S' THEKWINI MUNICIPALITY HAS MADE RECOMMENDA S THE NUMBERS OF VEHICLES NEEDED TO SATIFY ' DEMAND ON THE ROUTE.	ATIONS ARE	
12.3	21004R2206LS0	0047453 - CHESTERVILLE TO INKOSI ALBERT LUTH	ULI HOSPITAL	
	3 B: FROM CHE	STERVILLE EXTENSION 1, 2 & 3 TO INKOSI ALBERT	LUTHULI(CATO N	ANOR) HOSPITAL.
	SHEPSTONE RO	RVILLE EXTENSION 3 INTO CHESTERVILLE TOWNSH	ALONG DENNIS S	ERVILLE EXTENSION2 INTO NGWENYA ROAD , INTO DENNIS HEPSTONE, TURN RIGHT INTO BOOTH ROAD, RIGHT INTO BELLAIR NOR) HOSPITAL.
	RETURN. FROM THE TAXI RANK ON BELLAIR ROAD OPPOSITE INKOSI ALBERT LUTHULI (CATO MANOR) HOSPITAL, RIGHT INTO BELLAIR ROAD, LEFT INTO BOOTH ROAD, LEFT INTO DENNIS SHEPSTONE ROAD INTO CHESTERVILLE EXTENSION RETURN ALONG DENNIS SHEPSTONE ROAD INTO NGWENYA ROAD, LEFT INTO ROAD LEADING TO CHESTERVILLE EXTENSION 2 INTO CHESTERVILLE TOWNSHIP THEN INTO CHESTERVILLE EXTENSION 3 TAXI RANK.			

		transport Department: Transport Province of KwaZulu-Natal		GAZETTE LGKZNG06-2022-MAY REGION: ALL
12.4	2206KN2A6H1X0	00047435 - CHESTERVILLE TO INKOSI ALBE	RT LUTHULI.	
		RVILLE EXTENSION 1, 2 & 3 TO INKOSI ALBE	ERT LUTHULI (CATO MANOR) HOSPITAL	
	SHEPSTONE RC	RVILLE EXTENSION 3 INTO CHESTERVILLE		DN2 INTO NGWENYA ROAD, INTO DENNIS RIGHT INTO BOOTH ROAD, RIGHT INTO BELLAIR
	BOOTH ROAD, L	I RANK ON BELLAIR ROAD OPPOSITE INKO LEFT INTO DENNIS SHEPSTONE ROAD INTO		AL, RIGHT INTO BELLAIR ROAD, LEFT INTO NG DENNIS SHEPSTONE ROAD INTO NGWENYA HEN INTO CHESTERVILLE EXTENSION3 TAXI
12.5		0050220 - CONDITIONS / RESTRICTIONS MAY BE PICKED UP AND / OR SET DOWN (ONLY AT DESIGNATED TAXI RANKS OR TAX	I STOPS, WHICH SHALL EXCLUDE BUS STOPS.
	2.ON THE INBOU TAXI RANK.	JND TRIP TO ISIPINGO, NO PASSENGERS N	MAY BE PICKED UP END ROUTE FROM REAC	CHING MALUKAZI, UNTIL REACHING THE ISIPINGC
	3.ON THE RETU	RN TRIP TO UMBUMBULU, NO PASSENGEF	RS MAY BE SET DOWN UNTIL PASSING MAL	JKAZI , SUBJECT TO CONDITION5 BELOW.
	4.ENTRY OR RA BE SUPPLIED TO		RMITTED WITHOUT THE WRITTEN PERMISS	ION OF THE LANDLORD, A COPY OF WHICH MUST
), THE PICKING UP OR SETTING DOWN OF		E, AS CONTEMPLATED BY SECTION88(2)(B) OF RMITTED. A COPY OF SUCH AGREEMENT MUST
		HETHER ON-STREET OR OFF-STREET, ONL VEHICLES MUST HOLD ELSEWHERE AT DE		ED IN THE DEMARCATED AREA MAY OCCUPY THE
		S OR LETTERS OF AUTHORITY MUST BE P ROVINCIAL DESTINATIONS	RODUCED IN RESPECT OF ALL RANKS IN M	UNICIPAL AREAS, MAJOR TOWNS AND CITIES
	GOOD FAITH AN CONFLICT DUE	ND THAT SUCH ROUTE WILL BE INVALID SH TO HAVING BEEN APPROVED BASED ON IN	IOULD IT TRANSPIRE THAT THE ROUTE OR	IT HAS BEEN APPROVED AND ALLOCATED IN PORTION THEREOF WILL OR HAS CAUSED LIED TO THE BOARD OR AS A RESULT OF AN RECTION.
			NSURANCE AS WELL AS PERSONAL LIABILI	TY INSURANCE
12.6	ROUTE 1B FROM CHERSTE ALONG DENNIS ROAD, TURN LE SOLDIER WAY, I RIGHT INTO RUS	SHEPSTONE ROAD, TURN RIGHT INTO BO FT INTO UMBILO ROAD, TURN RIGHT INTO RIGHT INTO PINE STREET. OR (LEFT INTO)	BEREA ROAD (LEFT INTO WARWICK AVENU WEST STREET, TURN LEFT INTO ALIWAL ST	T INTO UMBILO ROAD RIGHT INTO FRANCOIS
	ROAD, LEFT INT	TO BELLAIR ROAD, RIGHT INTO BOOTH ROA SHEPSTONE, INTO NGWENYA ROAD, TUR		NTO SYDNEY ROAD, TURN RIGHT INTO FRANCOIS NTO CHESTERVILLE EXTENSION AND RETURN RVILLE EXTENSION2 AND PROCEED TO
		IGERS TO BE PICKED ALONG WEST STREE		
12.7		0161070 - DURBAN TO DURBAN WESTVILLE	UNIVERSITY	
	TURN LEFT INTO RESIDENTIAL AI RAMP, TURN RIG	DAD TAXI RANK, TURN LEFT INTO WARWIC O JAN SMUTS HIGHWAY OFF RAMP, TURN REA, RETURN ALONG FORTY FIFTH ROAD,	RIGHT INTO JAN SMUTS HIGHWAY TURN LE	OAD, PROCEED INTO 13 WESTBOUND HIGHWAY, FT INTO FORTY FIFTH ROAD VIA ETHEMBENI IRN LEFT INTO LEFT INTO UNIVERSITY ROAD OFF ILLE CAMPUS. FROM DURBAN WESTVILLE
	INTO FORTY FIF LEFT INTO N3 H GARDINER STR RANK, PROCEE ROAD LEADING	ITY OF DURBAN WESTVILLE CAMPUS ALOI TH ROAD VIA ETHEMBENI RESIDENTIAL AI IIGHWAY ON RAMP, JOIN Nº EASTBOUND H EET, TURN LEFT INTO COMMERCIAL ROAD D ALONG PINE STREET TURN RIGHT INTO TO WARWICK AVENUE (TOMATO HALL TA)	REA,AND RETURN ALONGFORTY FIFTH ROA IGHWAY, OLD DUTCH ROAD, INTO ALICE ST 0, TURN RIGHT INTO WALNUT ROAD, TURN F RUSSELL STREET, TURN LEFT INTO LEOPO	RAMP INTO JAN SMUTS HIGHWAY,TURN RIGHT D.TURN RIGHT INTO JAN SMUTS HIGHWAY,TURN REET,TURN RIGHT INTO SOLDIERS WAY INTO RIGHT INTO PINE STREET VIA PINE STREET TAXI LD STREET, TURN RIGHT INTO THE FEEDER
12.8		0047454 - CHESTERVILLE TO DURBAN		
	ROPAD, TURN F INTO N3 TURN L SRVICE ROAD E AVENUE, TURN TURN LEFT INTO	RIGHT INTO WIGGINS ROAD, LEFT INTO BEI LEFT INTO BEREA ROAD NORTH, PROCEED BEHIND ENGLISH MARKET) INTO TOMATO F LEFT INTO CANONGATE ROAD, PROCEED O BRICKFIELD, TURN RIGHT INTO JAN SMU	LLAIR ROAD, INTO JAN SMUTS HIGHWAY, TU D TO OLD DUTCH ROAD, INTO ALICE STREE HALL TAXI RANK AND RETURN AS FOLLOWS	

		transport Department: Transport Province of KwaZulu-Natal		GAZETTE LGKZNG06-2022-MAY REGION: ALL
12.9	1. ON THE INWA PASSENGERS M STREET, RUSSE SUBJECT TO AG JOURNEY NO P/ UNTIL REACHIN PASSENGERS M ENTRY OR RANI SUPPLIED TO TI CONTEMPLATEI PERMITTED. A C TAXIS THAT CAN DESIGNATED H IN PARTICULAR OF A ROUTE IS SHOULD IT TRAM INCORRECT OR BE RETURNED T LIABILITY INSUF	L STREET, LEOPOLD STREET, SYDNEY ROAD, I SREEMENT WITH AFFECTED TAXI ASSOCIATION ASSENGERS MAY BE PICKED UP ALONG WIGGI G BELLAIR ROAD AND ON THE RETURN JOURNI AT ONLY BE PICKED OR SET DOWN AT DESIGI KING ON PRIVATE PROPERTY IS NOT PERMITTE 1E BOARD. 6. WITHOUT HAVING ENTERED INTO D BY SECTION 88(2) (8) OF ACT 22 OF 2000, THE SOPY OF SUCH AGREEMENT MUST BE SUPPLIE N BE ACCOMODATED IN THE DEMARCATED ARE DLDING AREAS. 8. RANK PERMITS OR LETTERS MAJORTOWNS AND CITIES AND IN PARTICULAR SUBJECT TO THE CONDITION THERE FALSE INFORMATION SUPPLIED TO THE BOARI FO THE BOARD FOR CORRECTION.10. THE VEHI ANCE	3 BEREA STREET, ALICE STREET, SOLD IMBILO ROAD, PRAUCOIS AND LIKEZ. PI AS CONTEMPLATED BY SECTION88(2) (6 IS ROAD FROM THE CORNER OF WIGGI IS ROAD SENGERS MAY BE SET DOWN IATED TAXI STOPS OR TAXI RANK AND I D WITHOUT WRITTEN PERMISSION OF AN AGREEMENT WITH OTHER OPERAT PICKING UP OR SETTING DOWN OF PAS D TO THE BOARD.7. AT RANKS, WHETHE A MAY OCCUPY THE RANK, EXCESS VE DF AUTHORITY MUST BE PRODUCED IN INTER-PROVINCIAL DESTINATIONS9. T I APPROVED AND ALLOCATED IN GOOD DF WILL, OR HAS CAUSED CONFLICT DU O RAS ARESULT OF AN ERROR. IN SU	IERS WAY, PINE STREET, WEST STREET, ALIWA ICKING UP OF PASSENGERS EN ROUTE IS 0) OF ACT 22 OF 2000.3. ON FORWARD NS AND NEW DUNBAR ROADS (EGGUMENI) 1 ON THE SAME STRECH OFROAD4. BUS RANK OR BUS STOPS MAY NOT BE USED5. THE LANDLORD, A COPY OF WHICH MUST BE ORS ON A COMMON ROUTE, AS SENGERS ON SUCH ROUTE IS NOT ER ON STREET OR OFF STREET, ONLY THE HICLES MUST HOLD ELSEWHERE AT RESPECT OF ALL RANKS IN MUNICIPAL AREAS, IF ALLOCATION OF ANY ROUTE OR PORTION FAITH AND THAT SUCH ROUTE WILL BE INVALI JE TO IT HAVING BEEN APPROVED BASED ON CH INSTANCE THE OPERATING LICENCE MUST
12.10		79 - CHESTERVILLE TO PINETOWN.		
		RVILLE RANK RIGHT INTO SPINE ROAD LEFT INT TTO MOODIE STREET, RIGHT TO HILL STREET		D, RIGHT STAPLETON ROAD, LEFT TO OLD
12.11	KZPRERC271872	28 - CHESTERVILLE RANK TO WESTVILLE VARSI	TY COLLEGE.	
	FROM CHESTER	RVILLE RANK TO WARWICK AVENUE TO CANNON GE.	IGATE ROAD TO NO TURN TO ST JAMES /	AVENUE, TURN LEFT TO LINK ROAD TO
	RETURN ROUTE	:		
	RANK.	D TURN RIGHT TO ST JAMES AVENUE TO Nº TO		ROAD TO SERVICES ROAD TO CHESTERVILLE
12.12	KZPRERC27187	77 - DURBAN TO DURBAN WESTVILLE UNIVERSI	ΓY	
	INWARD JOURN	EY.		
	LEFT TO JAN SM AREA, RETURN	IUTS HIGHWAY OFF-RAMP, TURN RIGHT INTO J	AN SMUTS HIGHWAY, TURN LEFT TO FO AN SMUTS HIGHWAY, TURN LEFT INTO L	PROCEED TO 13 WESTBOUND HIGHWAY, TURN RT FIFTH ROAD VIA ETHEMBENI RESIDENTIAL INIVERSITY ROAD OFF-RAMP, TURN RIGHT INT(
	OUTARD JOURN	IEY:		
	RIGHT INTO FOR HIGHWAY, TURN SOLDIERS WAY VIA PINE STREE	ERSITY OF DURBAN WESTVILLE CA,PUS ALONG RTY FIFTH ROAD VIA ETHEMBENI RESIDENTIAL. I LEFT INTO Nº HIGHWAY ON RAMP, JOIN Nº EAS INTO GARDINER STREET, TURN LEFT INTO CON T TAXI RANK PROCEED ALONG PINE STREET, T OAD LEADING INTO WARWICK AVENUE (TOMAT	AREA AND RETURN ALONG FORTY FIFT ITBOUND HIGHWAY, OLD DUTCH ROAD, IMERCIAL ROAD, TURN RIGHT INTO WA URN RIGHT INTO RUSSEL STREET, TUR	H ROAD, TURN RIGHT INTO JAN SMUTS INTO ALICE STREET, TURN RIGHT INTO OLD LNUT ROAD, TURN RIGHT INTO PINE STREET
12.13	KZPRERC27188	26 - PAVILION TO PINETOWN.		
	ROAD, LEFT TO	RANK INTO SPINE ROAD TURN LEFT INTO N3, L MOODIE STREET, RIGHT TO HILL STREETND LE	FT INTO HILL STREET TAXI RANK AND R	
12.14	KZPRERC27188	75 - DURBAN TO WESTVILLE WESTWOOD CENTI	RE.	
	TURN LEFT TO .	H AVENUE (TOMATO HALL) TAXI RANK TURN RIC IAN SMUTS HIGHWAY OFF-RAMP, TURN RIGHT I VERSITY ROAD AND TURN RIGHT INTO MOTT R	NTO JAN SMUTS HIGHWAY PROCEED TO	

1		transport		GAZETTE
2		Department:		LGKZNG06-2022-MAY
4		Transport Province of KwaZulu-Natal		REGION: ALL
1)	Application Nur	nber: APP0138565	2)	Gazette Number: LGKZNG06-2022-MAY
3)	Applicant: M Mł ID NO. 7608295 Association: Cł		4)	Applicant Address: 51 SEVERN DRIVE WESTVILLE KWA-ZULU NATAL 3630
5)	Existing Licenc ID NO. NOT APP	e Holder: NOT APPLICABLE PLICABLE	6)	Existing Licence Holder Address: NOT APPLICABLE
7)	Type of applicat	tion: NEW OPERATING LICENCE	8)	Operating Licence Number: LGKZN1303000256
9)	Vehicle Type: M	INIBUS	10)	1 X 15 (SEATED) + 0 (STANDING)
11)	Region: DURBA	N CENTRAL		
12.1	2206P92206P90	0047454 - CHESTERVILLE TO DURBAN		
	INWARD JOURNEY FROM CHERVILLE EXTENSION 3 TO CHESTERVILLE TOWNSHIP ALONG MAHLATHI ROAD INTO NETLLETON ROAD, INTO WIGGINS ROPAD, TURN RIGHT INTO WIGGINS ROAD, LEFT INTO BELLAIR ROAD, INTO JAN SMUTS HIGHWAY, TURN LEFT INTO BRICKFIELD ROAD, TURN LEFT INTO N3 TURN LEFT INTO BEREA ROAD NORTH, PROCEED TO OLD DUTCH ROAD, INTO ALICE STREET (RIGHT INTO MARKET ROAD OR RIGHT INTO A SRVICE ROAD BEHIND ENGLISH MARKET) INTO TOMATO HALL TAXI RANK AND RETURN AS FOLLOWS: FROM TOMATO HALL TAXI RANK INTO WARWI AVENUE, TURN LEFT INTO CANONGATE ROAD, PROCEED THE WESTERN FREEWAY (N8), WESTBOUND, TURN LEFT INTO BRICKFIELD ROAD OFF-RAN TURN LEFT INTO BRICKFIELD, TURN RIGHT INTO JAN SMUTS HIGHWAY, TURN LEFT INTO BRICKFIELD ROAD OFF-RAN TURN LEFT INTO BRICKFIELD, TURN RIGHT INTO JAN SMUTS HIGHWAY, TURN LEFT INTO BRICKFIELD ROAD, SROD, INTOMAHLATHI ROAD AND PROCEED ALONG MAHLATHI TO CHESTERVILLE TOWNSHIP AND TO CHESERVILLE EXTENSIONS TAXI RANK.			
12.2	2206LS2206P90	0161070 - DURBAN TO DURBAN WESTVILLE UNIVERSITY		
	INWARD JOURNEY: FROM WILLS ROAD TAXI RANK, TURN LEFT INTO WARWICK AVENUE, TURN LEFT INTO CANONGATE ROAD, PROCEED INTO 18 WESTBOUND HIGHWAY, TURN LEFT INTO JAN SMUTS HIGHWAY OFF RAMP, TURN RIGHT INTO JAN SMUTS HIGHWAY TURN LEFT INTO FORTY FIFTH ROAD VIA ETHEMBENI RESIDENTIAL AREA, RETURN ALONG FORTY FIFTH ROAD, TURN LEFT INTO JAN SMUTS HIGHWAY, TURN LEFT INTO LEFT INTO UNIVERSITY ROAD OF RAMP, TURN RIGHT INTO UNIVERSITY ROAD AND PROCEED TO THE UNIVERSITY OF DURBAN WESTVILLE CAMPUS. FROM DURBAN WESTVILLE UNIVERSITY CAMPUS TO DURBAN:			
	OUTWARD JOURNEY: FROM UNIVERSITY OF DURBAN WESTVILLE CAMPUS ALONG UNIVERSITY ROAD, TURN LEFT AND ON RAMP INTO JAN SMUTS HIGHWAY, TURN RIGHT INTO FORTY FIFTH ROAD VIA ETHEMBENI RESIDENTIAL AREA, AND RETURN ALONGFORTY FIFTH ROAD, TURN RIGHT INTO JAN SMUTS HIGHWAY, TURN LEFT INTO N3 HIGHWAY ON RAMP, JOIN N6 EASTBOUND HIGHWAY, OLD DUTCH ROAD, INTO ALICE STREET, TURN RIGHT INTO SOLDERS WAY INTO GARDINER STREET, TURN LEFT INTO COMMERCIAL ROAD, TURN RIGHT INTO WALNUT ROAD, TURN RIGHT INTO PINE STREET VIA PINE STREET TAX RANK, PROCEED ALONG PINE STREET TURN RIGHT INTO RUSSELL STREET, TURN LEFT INTO LEOPOLD STREET, TURN RIGHT INTO THE FEEDER ROAD LEADING TO WARWICK AVENUE (TOMATO HALL TAXI RANK).			
12.3	21004R21004R0	0047433 - CHESTERVILLE TO DURBAN		
	FROM CHESTER	RVILLE TOWNSHIP, CHESTERVILLE EXTENSION 1&2 TO D	URBAN (TO	MATOHALL TAXI RANK).
	INWARD ROUTE	E:		
	1, RETURN ALO ROAD, TURN LE SOLDIERS' WAY RIGHT INTO RU	NG DENI SHEPTONE ROAD, TURN RIGHT INTO BOOTH R FT INTO UMBILO ROAD, TURN RIGHT INTO BEREA ROAD 7, RIGHT INTO PINE STREET) OR{LEFT INTO WEST STRE	OAD, LEFT (LEFT INTO ET, TURN L	, INTO DENIS SHEPSTONE ROAD, INTO CHESTERVILLE EXTENSION TO BELLAIR ROAD RIGHT INTO UMBILO RIGHT INTO FRANCOIS) WARWICK AVENUE, RIGHT INTO ALICE STREET, RIGHT INTO EFT INTO ALIWAL STREET, TURN LEFT INTO PINE STREET) TURN RKET ROAD RIGHT INTO SERVICE ROAD BEHIND THE ENGLISH
	RETURN.			
	ROAD, LEFT INT	O BELLAIR ROAD RIGHT INTO BOOTH ROAD, TURN LEFT SHEPSTONE ROAD, INTO NGWENYA ROAD, TURN LEFT IN	INTO DENI	ET, TURN RIGHT INTO SYDNEY ROAD, TURN RIGHT INTO FRANCOIS S SHEPSTONE INTO CHESTERVILLE EXTENSION AND RETURN D LEADING TO CHESTERVILLE EXTENSION2 AND PROCEED TO
	NB: NO PASSEN	IGERS TO BE PICKED ALONG WEST STREET.		

		transport		GAZETTE
9		Department: Transport		LGKZNG06-2022-MAY
	State State	Province of KwaZulu-Natal		REGION: ALL
12.4	21004R21004R0	0047449 - DURBAN TO WESTVILLE PRISC	N.	
	INWARD JOURN	NEY: FROM UNIVERSITY AVENUE TAXI RA DFF-RAMP INTO SPINE ROAD RIGHT INTO	NK INTO WARWICK AVENUE LEFT INTO CAN SPINE ROAD EXTENSION LEADING TO THE	NONGATE ROAD INTO THE WESTERN FREEWAY (8), WESTVILLE PRISON TAXI RANK.
	RETURN.			
		ROAD, RIGHT INTO SERVICE STATION RO		N8)EASTBOUND, INTO OLD DUTCH ROAD, RIGHT INTO AGAIN INTO SERVICE ROAD INTO UNIVERSITY
	IN TERM OF SEC DURBAN PAVILI 2.1 THE ROUTE RECOMMEND 2.2 THAT NO PIO CENTRE OR O ASSOCIATION	ECIFIC TO ROUTE 4 CTION 25(1)(C) THE PERMITS OF MEMBEF LION/WESTVILLE PRISON ROUTE AS A20 TO BE USED IS THAT AS GIVEN AS PER 7 DATION OF ETHEKWINI MUNICIPALITY AN CKING UP OR DROPPING AT THE PAVILLI DN SPINE ROAD,IS PERMITTED UNTIL SU V IS AUTHORIZED TO RANK ON THE PAVI ER OF THE PAVILION COMPLEX.	/11/2003 ARE AMENDED AS FOLLOWS: THE D ON SHOPPING CH TIME AS THE	SOCIATION WHO ARE PERMITTED TO OPERATE THE
		SSOCIATION UTILIZES THE UNIVERSITY	AVENUE TAXI	
	WHEN THE E AS REGARDS	ECISION IS REVIEWABLE BY THE BOARD THEKWINI MUNICIPALITY HAS MADE REC THE NUMBERS OF VEHICLES NEEDED T DEMAND ON THE ROUTE.	OMMENDATIONS ARE	
12.5	21004R2206LS0	0047453 - CHESTERVILLE TO INKOSI ALB	ERT LUTHULI HOSPITAL	
	3 B: FROM CHE	STERVILLE EXTENSION 1, 2 & 3 TO INKOS	I ALBERT LUTHULI(CATO MANOR) HOSPITA	۱L.
	SHEPSTONE RO	RVILLE EXTENSION 3 INTO CHESTERVILL DAD, INTO CHESTERVILLE EXTENSION 1,		SION2 INTO NGWENYA ROAD , INTO DENNIS IN RIGHT INTO BOOTH ROAD, RIGHT INTO BELLAIR
	BOOTH ROAD, L	LEFT INTO DENNIS SHEPSTONE ROAD IN	TO CHESTERVILLE EXTENSION RETURN AL	PITAL, RIGHT INTO BELLAIR ROAD, LEFT INTO ONG DENNIS SHEPSTONE ROAD INTO NGWENYA P THEN INTO CHESTERVILLE EXTENSION 3 TAXI
12.6	ROUTE 1B FROM CHERSTE ALONG DENNIS ROAD, TURN LE SOLDIER WAY, RIGHT INTO RU	SHEPSTONE ROAD, TURN RIGHT INTO E FT INTO UMBILO ROAD, TURN RIGHT INT RIGHT INTO PINE STREET. OR (LEFT INTO	OOTH ROAD, LEFT INTO BELLAIR ROAD RIG O BEREA ROAD (LEFT INTO WARWICK AVEI O WEST STREET, TURN LEFT INTO ALIWAL S), INTO CHESTERVILLE EXTENSIONI, RETURN GHT INTO UMBILO ROAD RIGHT INTO FRANCOIS NUE RIGHT INTO ALICE STREET, RIGHT INTO STREET, TURN LEFT INTO PINE STREET), TURN SERVICE ROAD BEHIND THE ENGLISH MARKET TO
	ROAD, LEFT INT	TO BELLAIR ROAD, RIGHT INTO BOOTH R SHEPSTONE, INTO NGWENYA ROAD, TU		I INTO SYDNEY ROAD, TURN RIGHT INTO FRANCOIS E, INTO CHESTERVILLE EXTENSION AND RETURN ERVILLE EXTENSION2 AND PROCEED TO
		IGERS TO BE PICKED ALONG WEST STRE		
12.7		00047435 - CHESTERVILLE TO INKOSI ALE		
	FROM CHESTER	RVILLE EXTENSION 1, 2 & 3 TO INKOSI AL	BERT LUTHULI (CATO MANOR) HOSPITAL	
	SHEPSTONE RO	RVILLE EXTENSION 3 INTO CHESTERVILL DAD, INTO CHESTERVILLE EXTENSION 1 I		SION2 INTO NGWENYA ROAD, INTO DENNIS I RIGHT INTO BOOTH ROAD, RIGHT INTO BELLAIR
	BOOTH ROAD, L	I RANK ON BELLAIR ROAD OPPOSITE INK LEFT INTO DENNIS SHEPSTONE ROAD IN	TO CHESTERVILLE EXTENSION RETURN AL	PITAL, RIGHT INTO BELLAIR ROAD, LEFT INTO ONG DENNIS SHEPSTONE ROAD INTO NGWENYA P THEN INTO CHESTERVILLE EXTENSION 3 TAXI

		transport		GAZETTE
9		Department:		LGKZNG06-2022-MAY
4		Transport Province of KwaZulu-Natal		REGION: ALL
1)	Application Nur	nber: APP0138868	2)	Gazette Number: LGKZNG06-2022-MAY
3)	Applicant: NM E ID NO. 57050209 Association: MF		4)	Applicant Address: B1683 MPUMLANGA TOWNSHIP P.O. HAMMERSDALE 3700
5)	Existing Licence ID NO. NOT APP	e Holder: NOT APPLICABLE PLICABLE	6)	Existing Licence Holder Address: NOT APPLICABLE
7)	Type of applicat	tion: NEW OPERATING LICENCE	8)	Operating Licence Number: LGKZN1503002638
9)	Vehicle Type: M		10)	1 X 9-16 (SEATED) + 0 (STANDING)
11)	Region: DURBA			
12.1		0052034 - MPUMALANGA TAXI RANK TO CATO RIDGE AND A		
		ANGA TAXI RANK– MEYIWA MAIN ROAD, TURN LEFT 2011 ST 3 / EDDY HAGAN, DRIVE INTO CATO RIDGE ABBATTOIR TAXI		URN RIGHT 74095 STREET, TURN LEFT P385 BECOMING R103/P1-3, ND RETURN BACK ON THE SAME ROUTE.
12.2	22065P22065F10	0052033 - MPUMALANGA – CAMPERDOWN.		
	INBOUND: FROM MPUMALANGA. ROUTE: P385, N3, P418, CHURCH STREET, VR PLANK SQUARE TO CAMPERDOWN TAXI RANK- ADJACENT TO CAMPERDOWN STATION (KPC0021).			
	ROUTE: VR PLA	OM CAMPERDOWN TAXI RANK – ADJACENT TO CAMPERDO NK SQUARE, SHEPSTONE, BISHOP, P418, N3, P385 TO MPUM		
12.3	22065P22065P00	0052035 - MPUMALANGA TAXI RANK TO UMLAAS ROAD.		
	P385, TURN LEF			FURN LEFT2011 STREET, TURN RIGHT 74095 STREET, TURN LEFT
	MEYIWA MAIN R	ROAD.		DE OFF-RAMP- JOIN R103, TURN RIGHT GEORGEDALE ROAD,
12.4		RDOWN, CATO RIDGE, GEORGEDALE DESTINATION MPUM/ 0052040 - MPUMALANGA TAXI RANK TO MATATIELE.	ALANGA	TOWNSHIP (ALL SECTIONS INCLUDING EMALANGENI).
	INBOUND: FROM PIETERMARITZE	M MPUMALANGA TAXI RANK, TURN RIGHT TO MEYIWA ROAE SURG, AND TURN OFF TO R56 UMLAAS ROAD. OND, IXOPO, UMZIMKHULU, KOSTAD TO OFFLOAD MATATIEL		
		OM MATATIELE TAXI RANK, STATION ROAD, MARKET ROAD, S ROAD, CAMPERDOWN, CATO RIDGE GEORGEDALE TO MF		
12.5	22065K2206R40	0052047 - MPUMALANGA TO WESTMEAD.		
	PASS MARIANH	ILL TOLL PLAZA, LEFT RICHMOND ROAD, LEFT WESTMEAD F	ROAD, L	TURN RIGHT 74095 STREET, TURN RIGHT P385, TURN RIGHT N3, EFT ALEXANDER ROAD, RIGHT TRAFFORD ROAD, LEFT RICHMOND AND RETURN BACK ON THE SAME ROUTE TO ALL UNITS WITHIN
12.6	22065K2206LS00	0052048 - MPUMALANGA TAXI RANK TO DURBAN.		
	PASS MARRIAN	HILL TOLL PLAZA, OR N3, LEFT M13, LEFT OLD MAIN ROAD P ORTH, RIGHT INTO BEREA ROAD, INTO WEST STREET, LEFT	INETOW	TURN RIGHT 74095 STREET, TURN RIGHT P385, TURN RIGHT N3, N, RIGHT STAPLETON ROAD, LEFT M13, LEFT N3, TURN LEFT INTO RUSSELL STREET AND RANK AT THE INTERSECTION OF RUSSELL
	ALTERNATIVE R	ROUTE.		
	FROM BEREA ROAD NORTH, INTO OLD DUTCH ROAD, INTO ALICE STREET, TURN RIGHT INTO GREY STREET, BECOMING BROAD STREET, RIGHT TURN SMITH STREET, RIGHT TURN RUSSELL STREET AND PROCEED TO RANK AS ABOVE, RETURN TRIP. FROM RANK AT THE INTERSECTION OF PINE STREET, LEFT TURN INTO NB, FROM THE N3 DRIVE BACKWARDS ON THE SAME ROUTE AS THE FORWARD TRIP.			

		transport Department: Transport Province of KwaZulu-Natal		GAZETTE LGKZNG06-2022-MAY REGION: ALL
12.7	22065P22068T10	052032 - MPUMALANGA - PIETERMARITZBURG	(VIA CHURCH STREET).	
		1 MPUMALANGA, P385, N3, N3/P338 (UMLAAS R KWANA (EAST), BOOM STREET TO BOOM / RET		INTERCHANGE, N3, BHAMBATHA (GREYTOWN),
		OM BOOM / TAXI TERMINAL (KPC0013), BOOM S HANGE, N3, P385.	TREET, MASUKWANA STREET (EAST), EC	CHO ROAD, ORTHMANN, NB, N3/P338 (UMLAAS
	ALTERNATIVE-	INBOUND		
		18, CHURCH STREET, VR PLANK SQUARE (CAM ROAD) INTERCHANGE, N3, MARKET ROAD INTE		
	P338 (UMLAAS F	18, CHURCH STREET, VR PLANK SQUARE (CAM ROAD), INTERCHANGE, N3, MARKET ROAD INTE STREET, PINE STREET, BOOM STREET.		
	ALTERNATIVE-	OUTBOUND,		
		ET, MASUKWANA (EAST), ECHO, ORTHMANN, N STONE, BISHOP, P418, N3, P385.	B, N3 / P338 (UMLAAS ROAD) INTERCHAN	GE, P418, CHURCH STREET, VR PLANK
			IP, ONLY OFFLOADING OF PASSENGERS	IS PERMITTED. THE LOADING OF PASSENGERS
12.8	22065P22065P00	0052043 - MPUMALANGA TO HAMMERSDALE		
	TURN KELY ROA	MPUMALANGA TAXI RANK ON MEYIWA MAIN R ND, TURN LEFT ANDERSON ROAD ELANGENI IN INCLUDING EMALANGENI)		
12.9	22065P2206RK0	0052046 - MPUMALANGA TAXI RANK TO PINETO	DWN.	
	LEFT M13, PASS	NANGA TAXI RANK ON MEYIWA MAIN ROAD, TI EVERTON, MAYTIME STORES, KLOOF, LEFT T ET BUS RANK AND RETURN BACK ON THE SAN	URN OLD MAIN ROAD, RIGHT ANDERSON	

		transport Department: Transport Province of KwaZulu-Natal		GAZETTE LGKZNG06-2022-MAY REGION: ALL
1)	Application Nun	nber: APP0139233	2)	Gazette Number: LGKZNG06-2022-MAY
3)	Applicant: BP No ID NO. 54121606 Association: DA		4)	Applicant Address: 596 MILKY WAY ROAD MARIANHILL PINETOWN 3610
5)	Existing Licence ID NO. 50111052	e Holder: TC NGUBANE 80087	6)	Existing Licence Holder Address: P O BOX 1227 ASHWOOD PINETOWN KWA-ZULU NATAL 3610
7)	Type of applicat	ion: DECEASED TRANSFER	8)	Operating Licence Number: LGKZN1503000144
9)	Vehicle Type: MI	NIBUS	10)	1 X 15 (SEATED) + 0 (STANDING)
11)	Region: DURBA	NWEST		
12.1	2206NB2206NB0	0048584 - CHARTER SERVICE		
	FROM DASSENH	IOEK TO POINT WITHIN PROVINCE OF KZN ONLY.N	O PICKING UP OF	SETTING DOWN OF PASSENGERS EN ROUTE.
12.2	FROM DASSENH RICHMOND ROA	D THEN TURN LEFT INTO GLENUEGIE ROAD, TURN	CEED AND TURN	LEFT INTO OLD RICHMOND ROAD M WHICH BECOMES ITH AND THEN LEFT INTO CROMPTON STREET, TURN LEFT INTO E AND LEFT INTO NEW GERMANY SHOPPING CENTRE.
	RETURN:			
	SHEPSTONE RO	AD AND RIGHT INTO CROMPTON PROCEED AND T	URN RIGHT INTO	NUE AND THEN RIGHT INTO ESCOMBE ROAD, LEFT INTO OLD MAIN ROAD THEN LEFT INTO ANDERSON STREET TAXI RANK D M1 THEN THE REST IS THE SAME AS FORWARD ROUTE.
12.3	2206NB21004R00	0047939 - DASSENHOEK TO DURBAN		
	ROAD, TURN RIC		RBAN, PROCEED	LEFT INTO OLD RICHMOND ROAD M WHICH BECOMES RICHMOND ALONG OLD DUTCH ROAD WHICH BECOMES ALICE STREET THEN D TO UNIVERSITY AVENUE RANK NO98
	PROCEED ONTO		REE WAY AND TUP	GHT INTO ALIWAL ROAD THEN INTO CANON GATE ROAD AND RN LEFT INTO RICHMOND ROAD MI WHICH BECOMES OLD FORWARD ROUTE.
12.4	2206NB2206R400	0047940 - DASSENHOEK TO WESTMEAD VIA MARIA	NRIDGE, KTT, NP	A AND SURPRISE FARM.
		IHOEK TAXI RANK PROCEED ALONG MULKY AND T AD, LEFT INTO AUBREY ROAD THEN LEFT INTO GIL		MI WHICH BECOMES RICHMOND ROAD, TURN LEFT INTO FT INTO WESTMEAD TAXI STOP.
		EAD TAXI STOP TURN RIGHT INTO SWANFIELD RO/ EED TO DASSENHOEK.	AD, RIGHT INTO F	RICHMOND ROAD, WHICH BECOMES MI, TURN RIGHT INTO MILKY

		transport Department: Transport Province of KwaZulu-Natal		GAZETTE LGKZNG06-2022-MAY REGION: ALL
1)	Application Nun	nber: APP0139235	2)	Gazette Number: LGKZNG06-2022-MAY
3)	Applicant: BP N ID NO. 54121600 Association: DA		4)	Applicant Address: 596 MILKWAY ROAD MARIANHILL 3610
5)	Existing Licence ID NO. 50111052	e Holder: TC NGUBANE 280087	6)	Existing Licence Holder Address: P O BOX 1227 ASHWOOD PINETOWN KWA-ZULU NATAL 3610
7)	Type of applicat	tion: DECEASED TRANSFER AND NEW OPERATING	8)	Operating Licence Number: LGKZN1503000445
9)	Vehicle Type: M	INIBUS	10)	1 X 15 (SEATED) + 0 (STANDING)
11)	Region: DURBA	N WEST		
12.1	.1 2206NB2206RK00047938 - DASSENHOEK TO PINETOWN VIA GERMANY. FROM DASSENHOEK TAXI RANK TURN LEFT INTO MILKY WAY, PROCEED AND TURN LEFT INTO OLD RICHMOND ROAD M WHICH BECOMES RICHMOND ROAD THEN TURN LEFT INTO GLENUEGIE ROAD, TURN RIGHT INTO LAUTH AND THEN LEFT INTO CROMPTON STREET, TURN LEFT INTO SHEPSTONE ROAD, RIGHT INTO ESCOMBE ROAD AND LEFT INTO CHELSEA AVENUE AND LEFT INTO NEW GERMANY SHOPPING CENTRE. RETURN: FROM NEW GERMANY DROP OFF/PICK UP POINT TURN RIGHT INTO CHELASEA AVENUE AND THEN RIGHT INTO ESCOMBE ROAD, LEFT INTO SHEPSTONE ROAD AND RIGHT INTO COMPTON PROCEED AND TURN RIGHT INTO CHELASEA AVENUE AND THEN RIGHT INTO ESCOMBE ROAD, LEFT INTO SHEPSTONE ROAD AND RIGHT INTO COMPTON PROCEED AND TURN RIGHT INTO OLD MAIN ROAD THEN LEFT INTO ANDERSON STREET TAXI RAI IN PINETOWN, TURN LEFT INTO OLD MAIN ROAD WHICH BECOME RICHMOND ROAD M THEN THE REST IS THE SAME AS FORWARD ROUTE.			
12.2	2206NB21004R00047939 - DASSENHOEK TO DURBAN FROM DASSENHOEK TAXI RANK INTO MILKY WAY, PROCEED STRAIGHT AND TURN LEFT INTO OLD RICHMOND ROAD M WHICH BECOMES RICHMOND ROAD, TURN RIGHT ONTO THE N3 FREE WAY RAMP TOWARDS DURBAN, PROCEED ALONG OLD DUTCH ROAD WHICH BECOMES ALICE STREET THEN RIGHT INTO MARKET ROAD AND RIGHT AGAIN INTO SERVICE ROAD THEN PROCEED TO UNIVERSITY AVENUE RANK NO38 FROM RANK NO.98 UNIVERSITY AVENUE TURN RIGHT INTO LANCERS ROAD AND RIGHT INTO ALIWAL ROAD THEN INTO CANON GATE ROAD AND PROCEED ONTO THE N3 FREE WAY RAMP, PROCEED ALONG NS FREE WAY AND TURN LEFT INTO RICHMOND ROAD MI WHICH BECOMES OLD RICHMOND ROAD, TURN RIGHT ONTO MILKY WAY THEN THE REST IS THE SAME AS FORWARD ROUTE.			
12.3	2206NB2206R400047940 - DASSENHOEK TO WESTMEAD VIA MARIANRIDGE, KTT, NPA AND SURPRISE FARM. FROM: DASSENHOEK TAXI RANK PROCEED ALONG MULKY AND TURN LEFT INTO MI WHICH BECOMES RICHMOND ROAD, TURN LEFT INTO SWANFIELD ROAD, LEFT INTO AUBREY ROAD THEN LEFT INTO GILITS ROAD AND LEFT INTO WESTMEAD TAXI STOP. RETURN. FROM: WESTMEAD TAXI STOP TURN RIGHT INTO SWANFIELD ROAD, RIGHT INTO RICHMOND ROAD, WHICH BECOMES MI, TURN RIGHT INTO MILKY WAY AND PROCEED TO DASSENHOEK.			

		transport		GAZETTE
9		Department: Transport		LGKZNG06-2022-MAY
~	ALCONOMIC AND A	Province of KwaZulu-Natal		REGION: ALL
1)	Application Nun	nber: APP0139238	2)	Gazette Number: LGKZNG06-2022-MAY
3)	Applicant: BP N ID NO. 54121606 Association: DA		4)	Applicant Address: 596 MILKY WAY ROAD MARIANHILL PINETOWN 3610
5)	Existing Licence ID NO. 50111052	e Holder: TC NGUBANE 280087	6)	Existing Licence Holder Address: P O BOX 1227 ASHWOOD PINETOWN KWA-ZULU NATAL 3610
7)	Type of applicat	ion: DECEASED TRANSFER AND NEW OPERATING	8)	Operating Licence Number: LGKZN1503000321
9)	Vehicle Type: M	INIBUS	10)	1 X 15 (SEATED) + 0 (STANDING)
11)	Region: DURBA	N WEST		
12.1	2206NB2206RK0	0047938 - DASSENHOEK TO PINETOWN VIA GERMANY.		
	RICHMOND ROA	IOEK TAXI RANK TURN LEFT INTO MILKY WAY, PROCEED . ID THEN TURN LEFT INTO GLENUEGIE ROAD, TURN RIGHT IAD, RIGHT INTO ESCOMBE ROAD AND LEFT INTO CHELSE	INTO LAU	JTH AND THEN LEFT INTO CROMPTON STREET, TURN LEFT INTO
	RETURN:			
	SHEPSTONE RC	MANY DROP OFF/PICK UP POINT TURN RIGHT INTO CHEL IAD AND RIGHT INTO CROMPTON PROCEED AND TURN RI URN LEFT INTO OLD MAIN ROAD WHICH BECOME RICHM	GHT INTO	OLD MAIN ROAD THEN LEFT INTO ANDERSON STREET TAXI RANK
12.2	2206NB21004R0	0047939 - DASSENHOEK TO DURBAN		
	ROAD, TURN RIG		PROCEED	LEFT INTO OLD RICHMOND ROAD M WHICH BECOMES RICHMOND ALONG OLD DUTCH ROAD WHICH BECOMES ALICE STREET THEN D TO UNIVERSITY AVENUE RANK NO98
	PROCEED ONTO		Y AND TU	IGHT INTO ALIWAL ROAD THEN INTO CANON GATE ROAD AND RN LEFT INTO RICHMOND ROAD MI WHICH BECOMES OLD S FORWARD ROUTE.
12.3	2206NB2206R40	0047940 - DASSENHOEK TO WESTMEAD VIA MARIANRIDGI	E, KTT, NP	A AND SURPRISE FARM.
		NHOEK TAXI RANK PROCEED ALONG MULKY AND TURN LE AD, LEFT INTO AUBREY ROAD THEN LEFT INTO GILITS RO		
		EAD TAXI STOP TURN RIGHT INTO SWANFIELD ROAD, RIG EED TO DASSENHOEK.	GHT INTO F	RICHMOND ROAD, WHICH BECOMES MI, TURN RIGHT INTO MILKY

		transport		GAZETTE
2		Department: Transport		LGKZNG06-2022-MAY
		Province of KwaZulu-Natal		REGION: ALL
1)	Application Nur	nber: APP0139258	2)	Gazette Number: LGKZNG06-2022-MAY
3)	Applicant: BS Z ID NO. 88011056 Association: ES		4)	Applicant Address: P O BOX 7155 ESIKHAWINI 3887
5)	Existing Licence ID NO. 42010555	e Holder: BA CHILI 502082	6)	Existing Licence Holder Address: DECEASED 3887
7)	Type of applicat	tion: DECEASED TRANSFER AND NEW OPERATING CONVERSION	8)	Operating Licence Number: 1354999
9) 11)	Vehicle Type: M Region: KING C		10)	1 X 9-16 (SEATED) + 0 (STANDING)
12.1	2207YW2207W3	00050647 - ESIKHAWINI TO RICHARDSBAY		
	DOWN THE B10	AWINI TAXI RANK, TURN LEFT INTO MTHOMBONI ROAD, RIGH (P106), PAST MADLANKALA, TURN RIGHT INTO R34 (JOHN RO SOULEVARD, THEN TURN LEFT INTO TAXI CITY RANK RICHAF	DSS PAI	MDLEBE MPUMA (EAST), INTO MELONI (1906). CARRY STRAIGHT RKWAY), TURN LEFT WEST CENTRAL ARTERIAL CARRY STRAIGHT 7, RETURN ALONG THE SAME ROUTE.
12.2	2207YW2207W3	00050648 - ESIKHAWINI TO RICHARDS BAY VIA ALTON		
	THE B10 (P106), ROAD, OFF LOA RETURN, STRAI	PAST MADLANKALA, TURN RIGHT INTO R34 (JOHN ROSS PA DING AT BUS STOP (MARINGINI), GHT ACROSS ALUMINA ALLEE. OFF LOADING AT AMALGAMA	RKWAY	MPUMA (EAST), INTO MELONI (P106), CARRY ON STRAIGHT DOWN), TURN RIGHT INTO ALUMINA ALLEE,100 METRES AWAY FROM THE NGINE GARAGE, IKHWEZI DEPORT BELL, SHELL GARAGE, ZCBF, T INTO TAXI RANK RICHARDSBAY, AND RETURN ALONG THE SAME
12.3	2207YW2207W3	00050655 - ESIKHAWINI (MPEMBENI) TO RICHARDS BAY		
	MPEMBENI (LEX	RN LEFT INTO WEST CENTRAL ARTERIAL, CARRY STRAIGHT	THE B1	RAIGHT ACROSS MDLEBE MPUMA ROBOTS ALONG 1987 TO 10 (P106), PAST MADLANKALA, TURN RIGHT INTO R34 (JOHN ROSS LION BOULEVARD, THEN LEFT INTO TAXI CITY RANK RICHARDSBAY
12.4	2207YW2207XJ0	0050650 - ESIKHAWINI TO EMPANGENI RAIL		
	R34 (JOHN ROS RANK, OFF LOA STREET, THEN I TO EMPANGNI (S PARKWAY), STRAIGHT INTO TANNER ROAD, OFF LOADING DING THEN TURN INTO MAIN ROAD, TURN LEFT AND RIGHT LEFT INTO LOT63 TAXI RANK, TURN RIGHT INTO № (NGOYA	AT KEN GRANT X ROAD K, TURN	N RIGHT INTO TANNER ROAD, TURN LEFT INTO 184, RIGHT INTO
12.5	2207YW2207XJ0	0050654 - ESIKHAWINI TO EMPANGENI LOT63		
	PARKWAY), STR	AWINI RANK, TURN LEFT INTO MTHOMBONI ROAD, STRAIGH RAIGHT INTO MAIN ROAD, OFF LOADING AT SPEEDY, TURN L 5, TURN RIGHT INTO MAXWELL STREET, THEN LEFT INTO LO	EFT INT	DI567, TURN RIGHT INTO N2, LEFT INTO R34 (JOHN ROSS TO PRESIDENT SWART AVENUE, OFF LOADING AT CENTRAL PARK, SI RANK EMPANGENI AND RETURN ALONG THE SAME ROUTE.
12.6	2207YW2207XJ0	0050657 - ESIKHAWINI (PORT DUNFORD) TO EMPANGENI		
	DEPART ESIKHAWINI RANK TO PORT DUNFORD, ALONG I537 TO KWAMOLI TEA ROOM AND TURN BACK ALONG I537, TURN LEFT INTO D1597, STRAIGHT TO MASONGO X ROADS, TURN LEFT INTO MDLEBE MPUMA, RIGHT INTO MELONI (P106), CARRY STRAIGHT DOWNTHE B10 (P106), PAST MADLANKAL, TURN LEFT INTO R34 (JOHN ROSS PARKWAY), TURN LEFT INTO TANNER ROAD, OFFLOADING AT KENTUCKY, POST OFFICE, EMRIC MOTORS, LEFT INTO B-RANK, BACK INTO MAIN ROAD, LEFT AND RIGHT INTO GRANTAM HIGHWAY, TURN RIGHT INTO MAXWELL STREET, THEN LEFT INTO LOT 63 TAXI RANK EMPANGNI, AND RETURN ALONG THE SAME ROUTE.			
12.7	2207YW220B8L0	00179114 - ESIKHAWINI TO KWADLANGEZWA.		
	ACROSS P2 (NG (POST OFFICE) ROUTE DEPART ROAD R102 TO I	OYE ROAD) AND STRAIGHT INTO D361 AND THERE AFTER T PICKING UP PASSENGERS AT KWADLANGEZWA TAXI RANK. ING KWADLANGEZWA TAXI RANK TO POST OFFICE, MFUND ESIKHAWINI TAXI RANK SITUATED AT MTHOMBENI ROAD DR	URNING AND RE O STRE OP OFF	THE ROBOTS AND CARRYING STRAIGHT DI567 AND STRAIGHT S RIGHT TO UNGOYE UNIVERSITY,KWADLANGEZWA TAXI RANK TURN ALONG THE SAME ROUTE IN RESPECT OF ETA AND THE ET,PICK UP AND DROP OFF PASSENGERS, STRAIGHT TO CROSS AND PICK UP, PASSENGERS AT ESIKHAWINI TAXI RANK AND KTA SHALL EXACTLY BE SIMILAR AS THAT OF ETA BY DEFINITION.

		transport Department: Transport		GAZETTE LGKZNG06-2022-MAY
	AND AND A DECIDENT	Province of KwaZulu-Natal		REGION: ALL
1)	Application Nur	nber: APP0139274	2)	Gazette Number: LGKZNG06-2022-MAY
3)	Applicant: KA M ID NO. 5207105 Association: UN		4)	Applicant Address: PO BOX11556 UMZINTO KWA ZULU-NATAL
5)	Existing Licenc ID NO. NOT APP	e Holder: NOT APPLICABLE PLICABLE	6)	4200 Existing Licence Holder Address: NOT APPLICABLE
7)	Type of applicat	tion: NEW OPERATING LICENCE	8)	Operating Licence Number: LGKZN1003000730
9)	Vehicle Type: M	INIBUS TAXI	10)	1 X 9-16 (SEATED) + 0 (STANDING)
11)	Region: UGU-O	GWINI		
12.1	2209WC2206LS0	00053657 - UMZINTO TO SCOTTBURGH & RETURN.		
	UP AT UMZINTC LEFT INTO R612 PROCEED PICK ALONG R612, PI LANE, PICK UP J UP AT RAILWAY STREET, BEACL DROP OFF AND	SECONDARY SCHOOL POINT, TURN LEFT INTO C. DROP OFF AND PICK UP AT UMZINTO PRISON, PF UP AND DROP OFF AT KWA SMITH TURN OFF, PR CK UP AND DROP OFF AT PENNY ROAD (PARK HIL AND DROP OFF AT HOME AFFAIRS TURN OFF, DRC STATION, DROP OFF AND PICK UP AT CONVENT 1 ROAD, DROP OFF AND PICK AT THE PILLAY MARK 1 ROAD, DROP OFF AND PICK AT THE PILLAY MARK	OURT ROAD DROF ROCEED ALONG RO OCEED PICK UP AI L GARAGE) PROC OP OFF AND PICK ROAD TURN OFF, KET, PROCEED AL 202 DROP OFF AT	URN LEFT INTO UMZINTO PARK RYNIE ROAD, DROP OFF AND PICK P OFF AND PICK UP AT OK FOOD MARKET PROCEED AND TURN 12 PICK UP AND DROP OFF AT KWAMELHLOENTOMBI POINT, ND DROP OFF AT ELLINGHAM ESTATES TURN OFF, PROCEED EED ALONG THE SAME ROAD PICK UP AND DROP OFF AT KARIMS UP AT CAFÉ ERICA AND TOTAL GARAGE POINT, DROP OFF AND PIC PROCEED ALONG FIRST STREET PARK RYNIE TURN LEFT INTO MA ONG MAIN STREET AT THE INTERSECTION TURN RIGHT INTO R 02 SCOTTBURGH MALLTURN OFF, DROP OFF AND PICK UP AT GJ IK.
12.2	2209WC2209WC (FORWARD JOU	:00053651 - 4. UMZINTO TO MALANGENI AREA IRNEY)		
12.3	FIRST NATIONA SAME ROAD, DF PICK UP PASSE PROCEED ALON INTERSECTION, INTERSECTION, PICK UP PASSE DROP OFF AT N AND PICK UP AT ROAD, DROP O OFF AND PICK UP AT SCHOOL. PROC AND PICK UP AT SCHOOL. PROC AND PICK UP AT ROAD, DROP OF AND PICK UP AT ESPERAN INTO UMZINTO TRADING STOR RIGHT INTO UM	L BANKS, TURN LEFT INTO ESPERANZA SEZELA R. ROP AND PICK UP PASSENGERS AT ESPERANZA C NGERS AT DRIFT STORE, PROCEED ALONG THE S IG THE SAME ROAD, DROP AND PICK UP PASSENG DROP AND PICK UP PASSENGERS AT ANAHLUBI I DROP AND PICK UP PASSENGERS AT NDLOVINI , NGERS AT SHABALALA POINT, PROCEED ALONG 702, DRO I SZEZLA OFF-RAMP, PROCEED ALONG RIO2, DRO I THE DI3 ROAD INTERSECTION, TURN LEFT INTO FF AND PICK UP AT NKOMBO INTERSECTION THEI P AT KWAMNGOMA TURN RIGHT INTO DI3 ROAD. EED ALONG DI3 ROAD UNTIL THE INTERSECTION I, WATHUSI, DROP OFF AND PICK UP AT MNGQUE A, TURN LEFT INTO BENEVA COMPOUND, DROP OF IG THE UNNAMED ROAD UNTIL BENEVA ESPARAN PICK UP AT EZIMANGVENI. DROP OFF AND PICK UP AT PICK UP AT ECHIBINI, DROP OFF AND PICK UP AT VZA LD SUGAR MILL, DROPO FF AND PICK UP AT STAN	OAD, DROP AND P DLD MILL, DROP AN DAME ROAD, DROP SERS AT EZIMANG STORE (KWAHLAN DROP OFF AND PICK I DP OFF AND PICK I D13. DROP OFF AI PROCEED ALONG WITH ESPERANZZ BUZENI CIRCLE, P F AND PICK UP A ZA SEZELA ROAD UP AT PLANGENT SOMKHANDI HOSI VDARD BANK AND OFF AD PICK UP A	I ROAD, DROP OFF AND PICK UP PASSENGERS AT STANDARD AND ICK UP PASSENGERS AT UMZINTO STATION, PROCEED ALONG THI ND 2 AND PICK UP PASSENGERS AT B3 INTERSECTION (PLANGWENI), SWENI, DROP OFF AND PICK UP PASSENGERS AT BENEVA ITI), DROP OFF AND PICK UP PASSENGERS AT KWAJJJI ICK UP PASSENGERS AT GLIBENI INTERSECTION, DROP OFF AND DROP AND PICK UP AT BON RAMP, PROCEED INTO R102 ROAD, JP PASSENGERS AT OLD SEZELA ROAD INTERSECTION, DROP OFF ND PICK UP AT KWASHANGE LOADING ZONE, PROCEED ALONG DT3 O AN UNNAMED ROAD, PROCEED ALONG THE SAME ROAD, DROP 5 THE SAME ROAD, PICK UP AND DROP OFF AT MHANGAMKHULU A SEZELA ROAD, CROSS OVER TO THE UNNAMED ROAD. DROP OFF IND FICK UP AT KWASHANGE LOADING DROP OFF AND PICK UP AT T MAGUNDENYANA, DROP OFF AND DROP OFF AND PICK UP AT T MAGUNDENYANA, DROP OFF AND PICK UP AT KWAMTHIYANE. INTERSECTION, TURN LEFT INTO ESPERANZA SEZELA ROAD, I AND ESPERANZA SEZELA ROAD INTERSECTION (PLANGWEN)), RN OFF. PROCEED ALONG THE SAME ROAD, DROP OFF AND PICK PITAL. DROP OFF AND PICK UP AT KISMET INTERSENTIONAL BANK. DROP OFF AND PICK UP AT KISMET INTERSENTIONAL BANK. DROP OFF AND PICK UP AT KISMET IT CHECKOUT. PROCEED ALONG THE SAME ROAD THEN TURN
12.3	FROM UMZINTC BOUNDARY, TU MISSION UMZUI INTERSECTION) TAXI RANK, TURN LEFT INTO OLD MAIN ROAD, TU RN LEFT INTO R102, DROP OFF ONLY AT HIBBERD WBE ROAD, DROP OFF ONLY AT THE INTERSECTIC AND R102, DROP OFF ONLY AT SOUTH PORT, TUR	ENE ALONG R102, I ON OF R102 AND UN RN OFF ALONG R102	PERANZA TO SEZELA ROAD, TURN RIGHT TO (12) SOUTH DROP OFF ONLY, AT THE INTERSECTION OF R02 PAIRVIEW MZUMBE STATION ROAD, DROP OFF MELVILLE ROAD 2, DROP OFF ONLY AT THE SEA PARK ALONG R02, TURN RIGHT RYDER ROAD, PROCEED INTO THE RANK, OFFLOAD AND PICK UP.
	RETURN JOURN	IEY.		
	INTO COLLEY S INTO ESPERAN SHABALALA, DF	TREET, TURN LEFT INTO BAZLEY STREET, LEFT AG ZA SEZELA RAOD, DROP OF AT BURTON INTERSEC	GAIN INTO R02, TU CTION OF ESPERA TION, TURN RIGH	ONE STREET, TURN RIGHT INTO REYNOLD STREET, TURN RIGHT JRN RIGHT AGAIN IN N2 FREEWAY NORTH BOUNDARY, TURN LEFT INZA SEZELA AND R02, DROP OFF AT KWA NYUSWA AT T INTO UMZINTO OLD MAIN ROAD, TURN RIGHT INTO UMZINTO OLD
12.4	2209WC21004R0	00053648 - UMZINTO TO DURBAN		
	R6129 (PARK R) INTO JEFFELS F INTO PRINCE M MANGOSUTHU S.J.SMITH HOST COAST ROAD, T PROCEED ALON 293 AND OFFLO	(NIE IXOPO ROAD), TURN LEFT INTO RIO4, THEN IN ROAD, DROP OFF POINT AT THE INTERSECTION OF CWAYIZENI DRICE, DROP OFF POINT EZIMBUZINI T HIGHWAY, DROP OFF POINT AT THE UMLAZI TEHU TEL ENTRANCE, PROCEED ALONG THE SOUTH CO. HEN TURN LEFT INTO EDWIN SWALES VC DRIVE, I GUMBILO ROAD THEN TURN RIGHT INTO GALE S AD PASSENGERS.	NTO N2 FREEWAY F PROSPECTION R TAXI RANK, PROCE IIS HOTEL ENTRAN AST, DROP OFF P PROCEED TO UME	URN LEFT INTO PARK RYNIE- UMZINTO ROAD, TURN LEFT INTO NORTH BOUND, TURN LEFT INTO JOYNER ROAD, TURN RIGHT ROAD, TURN RIGHT INTO OLD SOUTH COAST ROAD, TURN LEFT EED ALONG PRINCE MCWAYIZENI DRIVE, TURN RIGHT INTO ICE, PROCEED ALONG SOUTH COAST ROAD, DROP OFF POINT AT OINT AT MEREBANK RAILWAY STATION, PROCEED ALONG SOUTH SILO ROAD DROP OFF POINT AT KING EDWARD ENTRANCE, T INTO WARWICK AVENUE, TURN RIGHT INTO THE RANK NŒ900-
	(RETURN JOUR	NEY)		
	INTERSECTION LEFT INTO THE INTO R612, DRC	WITH SMITH STREET, TURN RIGHT INTO SOUTHEF R100, TURN RIGHT INTO R120, DROP OFF POINT A	RN FREEWAY (M4), T THE GJ CROOKE NCE, TURN RIGHT	TO WEST STREET, TURN RIGHT INTO PARK STREET AT THE LEFT INTO THE N2 SOUTH BOUND, PROCEED STRAIGHT, TURN ES HOSPITAL ENTRANCE, PROCEED ALONG THE R02, TURN RIGHT INTO PARK RYNIE UMZINTO ROAD, TURN RIGHT INTO UMZINTO ENGERS.

		transport Department: Transport		GAZETTE LGKZNG06-2022-MAY REGION: ALL
12.5	DEPART FROM D13 ROAD, PRO ENTRANCE, PR KELSO CLINIC S SAME ROAD AT INTO R102, DRO RESORT, PROC	ICEED, TURN LEFT INTO R102, DROP OFF A OCEED AT TEA GARDEN, DROP OFF AND PI SHELTER, PROCEED AND TURN RIGHT INTO HAPPY WANDERERS CARAVAN PARK CIRC JP OFF AND PICK UP AT ABRAMS FARM, TU	ND PICK UP AT SELBOURNE HOTEL GOLF C CK UP AT AIRES NURSERY TURN OFF, PRO KELSO STATION ROAD, DROP OFF AND PIC LE, DROP OFF AND PICK UP PASSENGERS,	NZA SEZELA ROAD PROCEED, TURN LEFT INTO LUB, DROP AND PICK UP AT UMDONI PARK CEED ALONG RO2, DROP OFF AND PICK UP AT XK UP AT THE STATION, PROCEED ALONG THE TURN BACK ALONG STATION ROAD, TURN RIGH NDD PICK UP AT ELLINGHAM ESTATE HOLIDAY
	INTO R102, DRC STATION ROAD PASSENGERS A NKOMBO POINT	PARK RYNIE STATION, TURN LEFT INTO R 1 P OFF AND PICK UP PASSENGERS AT ABR , TURN OFF PROCEED ALONG R102, DROP (T PENNINGTON TEA GARDENS, TURN OFF	AMS FARMS, PROCEED ALONG R02, DROP (DFF AND PICK UP PASSENGERS AT THE CLI , PROCEED, TURN RIGHT INTO B13 ROAD, D CTION, TURN RIGHT INTO SEZELA ESPERAN	NIC SHELTER, DROP OFF AND PICK UP
12.6	(FORWARD JOL	THE UMZINTO TAXI RANK, TURN LEFT AT T		TOWN BOARD, PROCEED TO SHAYAMOYA ALON(
	(RETURN JOUR	, SHAYAMOYA TOWNSHIP, PICK UP AT PASS	ENGERS, TURN LEFT TO TOWN BOARD, OF	F LOAD PASSENGERS, TURN RIGHT AND OFF FF LOAD AT UMZINTO TAXI RANK AND OFF LOAI
12.7		C00053654 - UMZINTO TO LUSIKISIKI.		
	FORWARD JOU	RNEY.		
			//ZINTO OLD MAIN ROAD, TURN LEFT INTO E Y AND PROCEED ALONG R 31 DIRECT TO LU	ESPERANZA SEZELA ROAD, TURN RIGHT INTO ⊠ SIKISIKI MUNICIPALITY TAXI RANK.
	RETURN JOURN	NEY.		
	AT SOUTH BRO	OM, PROCEED ALONG THE N2 FREEWAY, T SENGERS AT EPULANGWENI, OFF LOAD PA .OAD KISMET STORE AND OFF LOAD AT CH	JRN LEFT AT SEZELA INTER CHANGE, TURN	E BEGINNING OF № FREEWAY NORTH BOUND I LEFT AGAIN INTO ESPERANZA SEZELA ROAD, SENGERS AT ESPERANZA, OFF LOAD AT ENGINE I'URN RIGHT, OFF LOAD PASSENGERS AT
12.8	2209WC2206LS0 (FORWARD JOL	00053655 - UMZINTO TO PORT ST. JOHNS JRNEY)		
			OLD MAIN ROAD, TURN LEFT INTO ESPERA EED ALONG R 31, DIRECT TO PORT ST. JOHN	
	(RETURN JOUR	NEY)		
	SOUTH BROOM OFF LOAD AT B LOAD PASSENG PULANGWENI, (, PROCEED ALONG THE N2 FREEWAY, TURI URTON POINT AND OFF LOAD PASSENGER SERS AT NDLOVINI, OFF LOAD PASSENGER OFF LOAD PASSENGERS AT CHIBINI, OFF LO	N LEFT AT THE SEZELA INTERCHANGE, TUR S AT NYUSWA TURN OFF, OFF LOAD AT SHA S AT MAHLUBI STORE, OFF LOAD PASSENG	AD AT ENGEN GARAGE, OFF LOAD AT FNB AND

		transport Department: Transport Province of KwaZulu-Natal		GAZETTE LGKZNG06-2022-MAY REGION: ALL
1)	Application Nur	nber: APP0139346	2)	Gazette Number: LGKZNG06-2022-MAY
3)	Applicant: DLN ID NO. 81082658 Association: DL		4)	Applicant Address: 105 HIGHLANDS ROAD DURBAN NORTH 4051
5)	Existing Licence ID NO. 46101852	e Holder: MS MAPHUMULO 210087	6)	Existing Licence Holder Address: 105 HIGHLANDS ROAD DURBAN NORTH KWA-ZULU NATAL 4051
7)	Type of applicat	tion: DECEASED TRANSFER	8)	Operating Licence Number: LGKZN1403001921
9)	Vehicle Type: M		10)	1 X 22 (SEATED) + 0 (STANDING)
11)	Region: GREAT	ER NORTH		
12.2	STREET BECOM R102 AND PROC	IING M4, LEFT ON M43 / WATSON HIGHWAY, LEFT IN CEED TO STANGER OR VERULAM TAXI RANK AND R	ITO RIO2, RIGHT I	ALICE STREET BECOMING OLD FORT ROAD, LEFT INTO STANGER NTO MARKET LANE INTO TONGAAT TAXI RANK AND RETURN TO AN.
12.2	FROM RANKS 5 STREET BECOM GEORGE ROAD FROM RANK 55 SPAGHETTI JUN	IING NORTHERN FRÉEWAY Mª PROCEEDING TO LE LEFT INTO BALCOM STREET INTO STANGER TAXI IN BROOK STREET, RIGHT INTO RUSSELL STREET, ICTION, TAKE Nº NORTH, LEFT ON R74 PROCEED S.	Ó BOYD HIGHWA RANK, AND RETU LEFT INTO LEOP AME AS IN 1A TO	ICE STREET BECOMING OLD FORT ROAD, LEFT INTO STANGER Y, BECOMING 7398, LEFT P445, RIGHT N2, R74, LEFT INTO KING IRN ALONG THE SAME ROUTE IN REVERSE. OLD STREET BECOMING CANONGATE ROAD, RIGHT TO JOIN 18 TO BALCOM STREET TAXI RANK, STANGER AND RETURN. UTH, LEFT N3, LEFT OLD DUTCH ROAD, BECOMING ALICE STREET.
		EY STREET, RIGHT INTO PRINCE EDWARD STREET,	, LEFT INTO BRO	OK STREET TAXI RANK55.
12.3	FROM RANK 62 M4, LEFT OFF R ROUTE AS PER ALTERNATIVE SAME ROUTE A SAME ROUTE IN FROM TAXI RAN	AMP ON M41 PROCEED TO R102, RIGHT INTO WICK C BELOW. S SET OUT IN 3A, ALONG M4, LEFT ON M27 / UMDLO I REVERSE. IK IN IRELAND STREET, ALONG IRELAND STREET, F	STREET, LEFT IN TI LINK ROAD, PF	ET INTO FIELD STREET, RIGHT INTO OLD FORT ROAD, LEFT INTO ITO IRELAND STREET TAXI RANK AND RETURN ALONG THE SAME ROCEED TO IRELAND STREET TAXI RANK AND RETURN ALONG THE STREET, LEFT INTO R 02 BECOMING M41, RIGHT INTO M4 MING LEOPOLD STREET, LEFT INTO GREY STREET, RIGHT INTO
		ET, PRINCE ALFRED STREET RIGHT INTO ORDNAN D. STREET INTO TAXI RANK62.	UE KUAD, BECO	VIING LEOPOLD STREET, LEFT INTO GREY STREET, RIGHT INTO

		transport		GAZETTE
2		Department: Transport		LGKZNG06-2022-MAY
~		Province of KwaZulu-Natal		REGION: ALL
1)	Application Nun	nber: APP0139352	2)	Gazette Number: LGKZNG06-2022-MAY
3)	Applicant: DLN ID NO. 81082655 Association: DU		4)	Applicant Address: 105 HIGHLANDS ROAD DURBAN NORTH 4051
5)	Existing Licence ID NO. 46101852	e Holder: MS MAPHUMULO 210087	6)	Existing Licence Holder Address: 93 CHESTERFIELD ROAD NEWLANDS WEST, DURBAN KWA ZULU NATAL KWA-ZULU NATAL 4037
7)	Type of applicat	ion: DECEASED TRANSFER AND NEW OPERATING	8)	Operating Licence Number: LKNKZN0143995
9)	Vehicle Type: M	INIBUS TAXI	10)	1 X 9-16 (SEATED) + 0 (STANDING)
11)	Region: GREAT	ER NORTH		
12.1	21004R22027Q10	0049654 - DURBAN TO STANGER		
	STREET BECOM		HIGHWA	ICE STREET BECOMING OLD FORT ROAD, LEFT INTO STANGER IY, BECOMING P398, LEFT P445, RIGHT N2, R74, LEFT INTO KING JRN ALONG THE SAME ROUTE IN REVERSE.
		IN BROOK STREET, RIGHT INTO RUSSELL STREET, LEFT IN CTION, TAKE № NORTH, LEFT ON R74 PROCEED SAME AS		POLD STREET BECOMING CANONGATE ROAD, RIGHT TO JOIN 18 TO BALCOM STREET TAXI RANK, STANGER AND RETURN.
		K IN BALCOM STREET (STANGER) RIGHT INTO R74, ON RAN EY STREET, RIGHT INTO PRINCE EDWARD STREET, LEFT IN		DUTH, LEFT N3, LEFT OLD DUTCH ROAD, BECOMING ALICE STREET, OK STREET TAXI RANK55.
12.2	21004R22027Q10	0049655 - DURBAN TO STANGER		
	FROM TAXI RANK 55 IN BROOK STREET, RIGHT INTO RUSSELL STREET, RIGHT INTO ALICE STREET BECOMING OLD FORT ROAD, LEFT INTO STANGER STREET BECOMING M4, LEFT ON M43 / WATSON HIGHWAY, LEFT INTO R02, RIGHT INTO MARKET LANE INTO TONGAAT TAXI RANK AND RETURN TO R102 AND PROCEED TO STANGER OR VERULAM TAXI RANK AND RETURN TO DURBAN.			
12.3	21004R2206U200	0049656 - DURBAN TO VERULAM		
		AMP ON M41 PROCEED TO R102, RIGHT INTO WICK STREET		FT INTO FIELD STREET, RIGHT INTO OLD FORT ROAD, LEFT INTO NTO IRELAND STREET TAXI RANK AND RETURN ALONG THE SAME
	ALTERNATIVE SAME ROUTE AS SAME ROUTE IN		ROAD, PI	ROCEED TO IRELAND STREET TAXI RANK AND RETURN ALONG THE
	STANGER STRE	K IN IRELAND STREET, ALONG IRELAND STREET, RIGHT IN ET, PRINCE ALFRED STREET RIGHT INTO ORDNANCE ROA D STREET INTO TAXI RANK62.		X STREET, LEFT INTO R02 BECOMING M41, RIGHT INTO M4 MING LEOPOLD STREET, LEFT INTO GREY STREET, RIGHT INTO

		transport Department: Transport Province of KwaZulu-Natal		GAZETTE LGKZNG06-2022-MAY REGION: ALL
1)	Application Nun	nber: APP0139368	2)	Gazette Number: LGKZNG06-2022-MAY
3)	Applicant: PN N ID NO. 75100707 Association: MF		4)	Applicant Address: D 1294 NGUNEZI RDMPUMALANGA T/SHIP HAMMARSDALE
5)	Existing Licence ID NO. 65052354	e Holder: SN NTULI 499086	6)	3699 Existing Licence Holder Address: D1294 HAMMERSDALE KWA-ZULU NATAL 3699
7)	Type of applicat	tion: DECEASED TRANSFER AND NEW OPERATING	8)	Operating Licence Number: LGKZN1503000128
9)	Vehicle Type: M		10)	1 X 15 (SEATED) + 0 (STANDING)
11)	Region: DURBA	N WEST		
12.1	22065P22065Q00	0052034 - MPUMALANGA TAXI RANK TO CATO RIDGE AND A	BBATOI	R.
		ANGA TAXI RANK- MEYIWA MAIN ROAD, TURN LEFT 2011 ST 3 / EDDY HAGAN, DRIVE INTO CATO RIDGE ABBATTOIR TAX		URN RIGHT 74095 STREET, TURN LEFT P385 BECOMING R103/P1-3, ND RETURN BACK ON THE SAME ROUTE.
12.2	22065P22065F10	0052033 - MPUMALANGA – CAMPERDOWN.		
		/I MPUMALANGA. 3, P418, CHURCH STREET, VR PLANK SQUARE TO CAMPERI	DOWN T	AXI RANK- ADJACENT TO CAMPERDOWN STATION (KPC0021).
		OM CAMPERDOWN TAXI RANK – ADJACENT TO CAMPERDO NK SQUARE, SHEPSTONE, BISHOP, P418, N3, P385 TO MPUN		
12.3		0052035 - MPUMALANGA TAXI RANK TO UMLAAS ROAD.		v
	P385, TURN LEF			FURN LEFT2011 STREET, TURN RIGHT 74095 STREET, TURN LEFT
	MEYIWA MAIN R			DE OFF-RAMP- JOIN R103, TURN RIGHT GEORGEDALE ROAD,
12.4		0052040 - MPUMALANGA TAXI RANK TO MATATIELE.		
	PIETERMARITZE	/I MPUMALANGA TAXI RANK, TURN RIGHT TO MEYIWA ROAE BURG, AND TURN OFF TO R56 UMLAAS ROAD. NND, IXOPO, UMZIMKHULU, KOSTAD TO OFFLOAD MATATIEI		
		OM MATATIELE TAXI RANK, STATION ROAD, MARKET ROAD S ROAD, CAMPERDOWN, CATO RIDGE GEORGEDALE TO MI		
12.5	22065K2206R400	0052047 - MPUMALANGA TO WESTMEAD.		
	PASS MARIANHI	ILL TOLL PLAZA, LEFT RICHMOND ROAD, LEFT WESTMEAD I	ROAD, L	TURN RIGHT 74095 STREET, TURN RIGHT P385, TURN RIGHT N3, EFT ALEXANDER ROAD, RIGHT TRAFFORD ROAD, LEFT RICHMOND AND RETURN BACK ON THE SAME ROUTE TO ALL UNITS WITHIN
12.6	22065K2206LS00	0052048 - MPUMALANGA TAXI RANK TO DURBAN.		
	PASS MARRIANI	HILL TOLL PLAZA, OR N3, LEFT M13, LEFT OLD MAIN ROAD F ORTH, RIGHT INTO BEREA ROAD, INTO WEST STREET, LEFT	PINETOW	TURN RIGHT 74095 STREET, TURN RIGHT P385, TURN RIGHT N3, N, RIGHT STAPLETON ROAD, LEFT M13, LEFT N3, TURN LEFT INTO RUSSELL STREET AND RANK AT THE INTERSECTION OF RUSSELL
	ALTERNATIVE R	OUTE.		
	SMITH STREET,		S ABOVE	IGHT INTO GREY STREET, BECOMING BROAD STREET, RIGHT TURN E, RETURN TRIP- FROM RANK AT THE INTERSECTION OF PINE JTE AS THE FORWARD TRIP.

		transport Department: Transport Province of KwaZulu-Natal		GAZETTE LGKZNG06-2022-MAY REGION: ALL
12.7	22065P22068T10	0052032 - MPUMALANGA - PIETERMARIT	ZBURG (VIA CHURCH STREET).	
		/ MPUMALANGA, P385, N3, N3/P338 (UM KWANA (EAST), BOOM STREET TO BOC) INTERCHANGE, N3, BHAMBATHA (GREYTOWN),
		OM BOOM / TAXI TERMINAL (KPC0013), E HANGE, N3, P385.	300M STREET, MASUKWANA STREET (EAST), E	CHO ROAD, ORTHMANN, NB, N3/P338 (UMLAAS
	ALTERNATIVE-	INBOUND		
			RE (CAMPERDOWN TAXI RANK KPX0021, VR PLAI D INTERCHANGE, N3, BHAMBATHA (GREYTOWI	
	(B) P385, N3, P41 P338 (UMLAAS F		RE (CAMPERDOWN TAXI RANK KPX0021), VR PL/ AD INTERCHANGE, N3, ARMITAGE, CHATTERTO	
	ALTERNATIVE-	OUTBOUND,		
		ET, MASUKWANA (EAST), ECHO, ORTHN STONE, BISHOP, P418, N3, P385.	IANN, N3, N3 / P338 (UMLAAS ROAD) INTERCHAN	IGE, P418, CHURCH STREET, VR PLANK
				S IS PERMITTED. THE LOADING OF PASSENGERS
12.8	22065P22065P00	0052043 - MPUMALANGA TO HAMMERSE	DALE	
	TURN KELY ROA		MAIN ROAD, TURN LEFT2011 STREET, TURN RIG GENI INDUSTRIES AND RETURN BACK ON THE S	

		transport Department: Transport Province of KwaZulu-Natal		GAZETTE LGKZNG06-2022-MAY REGION: ALL
1)	Application Nun	nber: APP0139433	2)	Gazette Number: LGKZNG06-2022-MAY
3)	Applicant: M MT ID NO. 0004175 ⁷ Association: NC	54089	4)	Applicant Address: 11 MOPANI STREET KINGSBURG 4126
5)	Existing Licence ID NO. NOT APF	• Holder: NOT APPLICABLE •LICABLE	6)	Existing Licence Holder Address: NOT APPLICABLE
7)	Type of applicat	ion: NEW OPERATING LICENCE	8)	Operating Licence Number: NOTAVAILABLE
9)	Vehicle Type: O	THER	10)	1 X 0 (SEATED)
11)	Region: ETHEK	WENI AND ILEMBE		
12.1	11 MOPANI STRI THE VEHICLE S STREET, PROCE THEN TURN LEF PICK-UP 1 LEAR PASS KERBY CF DRIVE, PROCEE	ED AT T-JUNCTION TURN RIGHT TO JOIN POPLAR ROAD T, PROCEED THEN TURN LEFT TO JOIN SEADONE ROAD NER AT HOUSE NUMBER 101 STANWICK ROAD, PROCEE YSTALS AND TRINKETS, PROCEED AND JOIN FIDDLEW D THEN TURN LEFT AND PROCEED TO DOON HEIGHTS PARK THE VEHICLE AND WAIT FOR SCHOOL DEPARTUI	D, PROCEED D, PROCEED ED TO HOUS OOD DRIVE, PRIMARY SO	ROCEED AND PICK-UP2 LEARNERS AT HOUSE NUMBER 13 MOPANI AND PICK-UP2 LEARNERS AT HOUSE NUMBER 22 POPLAR ROAD STRAIGHT AT T-JUNCTION LEFT TO JOIN STANWICK ROAD AND E NUMBER 107 AND PICK-UP 2 LEARNERS, PROCEED STRAIGHT PROCEED STRAIGHT THEN TURN RIGHT TO JOIN LONGACRE 2HOOL AND DROP ALL THE LEARNERS. E SAME ROUTE TO PICK-UP ALL THE LEARNERS AND DROP THEM

		transport		GAZETTE
2		Transport		
	AND SHORE SUIT	Province of KwaZulu-Natal		REGION: ALL
1)	Application Num	ber: APP0139499	2)	Gazette Number: LGKZNG06-2022-MAY
3)	Applicant: DG No ID NO. 57011607 Association: NTI		4)	Applicant Address: H 397 MARTIN GUMEDE NTUZUMA T/SHIP NTUZUMA 4359
5)	Existing Licence ID NO. 54040353	Holder: I NGCOBO 20083	6)	Existing Licence Holder Address: AVOCA HILLS QUARRY HEITHTS DURBAN KWA-ZULU NATAL 4008
7)	Type of applicati	on: DECEASED TRANSFER AND NEW OPERATING	8)	Operating Licence Number: LGKZN1403001231
9)	Vehicle Type: MII Region: GREATE		10)	1 X 12 (SEATED) + 0 (STANDING)
11) 12.1		D049298 - NTUZUMA TO PHOENIX (UMHLANGA)		
	FROM THE STAR WITHIN NTUZUM HIGHWAY RIGHT RIGHT INTO LIGH AND PROCEED T M41 AND PROCE	TING POINT (ITHENDELE DRIVE TAXI RANK)NEAR KWANOZ IA TOWNSHIP ALONG ITHENDELE DRIVE LEFT INTO NTUZUI INTO INTO M41 LEFT INTO UMHLANGA ROCKS DRIVE INTO IT HOUSE ROAD LEFT INTO AN ON RAMP TO THE M4 RIGHT O THE RANK (S) AS PER ANY OF THE ROUTES (1.1 TO 1.5) A ED AS PER THE ABOVE ROUTE.	MA ACC LIGHTH INTO AI	DPPING CENTRE ALONG ANY OF THE INNER CIRCLE ROUTESI TO 4 ESS ROAD INTO INDUSTRIAL PARK ROAD LEFT INTO PHOENIX OUSE ROAD LEFT INTO TANAGER WAY RIGHT INTO LAGOON DRIVE RGYLE ROAD LEFT INTO UMGENI ROAD LEFT INTO UMGENI ROAD LTIVE ROUTE ALONG THE M25 LEFT INTO THE N2 RIGHT INTO THE
12.2	2206S92206MY00	0049300 - KWAMASHU TO NTUZUMA		
	THE INNER CIRC 6.1.1 ALTERNATI FROM KWAMASI- DRIVE, RIGHT IN INNER CIRCLE R 6.2. BESTER'S TA FROM BESTER'S ROUTE(S) 1 TO 4 6.3. KWAMASHU FROM KWAMASHU FROM KWAMASH	LE ROUTES WITHIN NTUZUMA AND TO THE RANK ON ITHEN VE ROUTE 10 MAIN TAXI RANK ON MALANDELA ROAD, INTO BHEJANE TO IBHUCU DRIVE, RIGHT INTO UMBHALANE, RIGHT INTO IP OUTES WITHIN NTUZUMA TAKE-OUT AND TO THE END POIN XI RANK TO NTUZUMA TAXI RANK, LEFT INTO NTUZUMA ACCESS ROAD, RIGHT IN ABOVE, AND TO THE END POINT ON ITHENDELE DRIVE AN CROSSROADS TO NTUZUMA U CROSSROADS TO XI RANK, LEFT INTO MALANDELA ROAD	NDELE E ROAD, I HOBHE A NT ON IT ITO ITHE D BHEK D, LEFT	LEFT INTO NYALA ROAD, INTO UNDIYAZANA GROVE, INTO INGCEBO AVENUE, LEFT INTO ITHENDELE DRIVE AND PROCEED TO THE "HENDELE DRIVE NEAR BHEKUZULU DROVE. ENDELE DRIVE AND PROCEED TO ANY OF THE INNER CIRCLE
12.3	FROM ITHENDEL RIGHT INTO KWA RANK OR RIGHT	MASHU HIGHWAY (M25) INTO NORTH COAST ROAD INTO U INTO LEOPOLD STREET RIGHT INTO WARWICK AVENUE IN	MGENI I TO CEN	3 ANY OF ROUTES (S)1 TO 4 ABOVE INTO NTUZUMA ACESS ROAD ROAD (PROCEED TO SOLDIER'S WAY AND TO SOLDIER'S WAY TAXI TENARY ROAD AND PROCEED TO CENTENARY ROAD TAXI RANK.
	ROUTES 1 TO 4 A	E DRIVE TAXI RANK NEAR KWANOZAZA SHOPPING CENTRI ABOVE INTO KWAMASHU HIGHWAY(M25) RIGHT INTO THE N. ROAD AND PROCEED TO THE END POINTS AS IN1.1 ABOVE.	2 LEFT	3 ANY OF THE INNER CIRCLE ROUTES WITHIN NTUZUMA AS PER INTO INANDA ROAD (M21) INTO SEA COW LAKE ROAD RIGHT INTO
	UMGENI ROAD (N	M19) ALONG UMGENI ROAD AND PROCEED TO THE END PO	INTS AS	
	DUTCH ROAD (LE	TING POINT IN 1.1 ABOVE INTO KWAMASHU HIGHWAY RIGH EFT INTO CENTENARY ROAD AND PROCEED TO CENTENAR O SOLDIER'S WAY TAXI RANK.	it into Xy roae	THE N2 ALONG THE N2 LEFT INTO THE N3 ALONG THE N3 INTO OLD) TAXI RANK OR INTO ALICE STREET RIGHT INTO SOLDIER'S WAY
	RIGHT INTO BRIC	CKHILL ROAD INTO POINT ROAD RIGHT INTO BAY TERRACE	RIGHT	ORTH COAST ROAD INTO UMGENI ROAD LEFT INTO ARGYLE ROAD INTO STANGER STREET LEFT INTO ORDNANCE ROAD LEFT INTO SEED TO SOLDIER'S WAY TAXI RANK OR INTO LEOPOLD STREET NARY ROAD TAXI RANK.
12.4	2206MY2206RK00	0049296 - NTUZUMA TO PINETOWN		
	NTUZUMA TOWN N2 ALONG THE N LEFT INTO MOOD AND	ISHIP ALONG ITHENDELE DRIVE LEFT INTO NTUZUMA ACCE 12 LEFT INTO INANDA ROAD (M21) OFF RAMP RIGHT INTO UI DIE STREET RIGHT INTO HILL STREET AND PROCEED TO TH	EDD ROA MGENI I HE END	
	INTO OLD MAIN F AND	ROAD RIGHT INTO MOODIE STREET RIGHT INTO HILL STREI	ET AND	
	VOLEK ROAD LE ESCOM ROAD RI LEFT INTO MALC	FT INTO SHEPSTONE ROAD LEFT INTO REGENT STREET RI GHT INTO OLD MAIN ROAD RIGHT INTO TRAFFORD ROAD L	GHT INT EFT INT	FINTO UMGENI ROAD (M9) ALONG THE M19 RIGHT INTO OTTO TO CHELSEA AVENUE LEFT INTO CHELSEA AVENUE LEFT INTO O HILLCLIMB ROAD LEFT INTO KYALAMI ROAD INTO CIRCUIT ROAD D LEFT INTO OLD MAIN ROAD RIGHT INTO MOODIE STREET RIGHT

		transport Department: Transport Province of KwaZulu-Natal	GAZETTE LGKZNG06-2022-MAY REGION: ALL
12.5	2206MY2206U20	00049297 - NTUZUMA TO VERULAM	
	WITHIN NTUZUN LEFT INTO R10	MA TOWNSHIP ALONG ITHENDELE DRIVE LEFT INTO	KWANOZAZA SHOPPING CENTRE ALONG ANY OF THE INNER CIRCLE ROUTES NTUZUMA ACCESS ROAD RIGHT INTO KWAMASHU HIGHWAY (105) ALONG THE M25 R102 RIGHT INTO WICK STREET LEFT INTO IRELAND STREET AND PROCEED TO AN
			NTO INDUSTRIAL PARK ROAD LEFT INTO PHOENIX HIGHWAY LEFT INTO R02 AND
	RESTRICTION: I	NO PICKING UP OF PASSENGERS ON PHOENIX HIG	łWAY.
12.6	21004R2206MY0	00049299 - DURBAN TO NTUZUMA	
	HIGHWAY (M25)		ALBERT STREET INTO UMGENI ROAD INTO NORTH COAST ROAD INTO KWAMASHU JMA ACCESS ROAD RIGHT INTO ITHENDELE DRIVE AND PROCEED TO NTUZUMA
			EFT INTO ALICE STREET LEFT INTO ALBERT STREET INTO UMGENI ROAD INTO EED TO THE END POINT ALONG ROUTES IN5.1 ABOVE.
	TAXI RANK RIGI		INTO LEOPOLD STREET INTO CANONGATE ROAD OR FROM CENTENARY ROAD TET INTO CANONGATE ROAD INTO THE WESTERN FREEWAY (13) INTO THE N2 LEFT IT ALONG ROUTES IN5.1 ABOVE.

	transport Department: Transport Province of KwaZulu-Natal		GAZETTE LGKZNG06-2022-MAY REGION: ALL
1)	Application Number: APP0139566	2)	Gazette Number: LGKZNG06-2022-MAY
3)	Applicant: DLN MAPHUMULO ID NO. 8108265523087 Association: DURBAN-VERULAM TAXI ASSOCIATION	4)	Applicant Address: 105 HIGHLANDS ROAD DURBAN NORTH 4051
5)	Existing Licence Holder: MS MAPHUMULO ID NO. 4610185210087	6)	Existing Licence Holder Address: 105 HIGHLANDS ROAD DURBAN NORTH KWA-ZULU NATAL 4051
7)	Type of application: DECEASED TRANSFER	8)	Operating Licence Number: LGKZN1402000167
9)	Vehicle Type: MIDIBUS	10)	1 X 22 (SEATED) + 0 (STANDING)
11)	Region: GREATER NORTH		
	FROM TAXI RANK 55 IN BROOK STREET, RIGHT INTO RUSSELL STR STREET BECOMING M4, LEFT ON M43 / WATSON HIGHWAY, LEFT IN R102 AND PROCEED TO STANGER OR VERULAM TAXI RANK AND R	ITO RI02, RIGHT	NTO MARKET LANE INTO TONGAAT TAXI RANK AND RETURN TO
12.2	21004R22027Q10049654 - DURBAN TO STANGER FROM RANKS 55 IN BROOK STREET, RIGHT INTO RUSSELL STREET STREET BECOMING NORTHERN FREEWAY M4 PROCEEDING TO LE- GEORGE ROAD, LEFT INTO BALCOM STREET INTO STANGER TAXI FROM RANK 55 IN BROOK STREET, RIGHT INTO RUSSELL STREET, SPAGHETTI JUNCTION, TAKE N2 NORTH, LEFT ON R74 PROCEED S FROM TAXI DAWL IN DALCOM STREET, (STANGER DOLDING INTO AT	Ó BOYD HIGHWA RANK, AND RETU LEFT INTO LEOF AME AS IN 1A TO	Y, BECOMING 1998, LEFT P445, RIGHT N2, R74, LEFT INTO KING IRN ALONG THE SAME ROUTE IN REVERSE. OLD STREET BECOMING CANONGATE ROAD, RIGHT TO JOIN 19 TO BALCOM STREET TAXI RANK, STANGER AND RETURN.
	FROM TAXI RANK IN BALCOM STREET (STANGER) RIGHT INTO R74, RIGHT INTO GREY STREET, RIGHT INTO PRINCE EDWARD STREET,		
12.3	21004R2206U200049656 - DURBAN TO VERULAM FROM RANK 62 IN PRINCE EDWARD STREET, ALONG PRINCE EDW/ M4, LEFT OFF RAMP ON M41 PROCEED TO R102, RIGHT INTO WICK ROUTE AS PER C BELOW. ALTERNATIVE SAME ROUTE AS SET OUT IN 3A, ALONG M4, LEFT ON M27 / UMDLO SAME ROUTE IN REVERSE. FROM TAXI RANK IN IRELAND STREET, ALONG IRELAND STREET, R STANGER STREET, PRINCE ALFRED STREET RIGHT INTO ORDNAN PRINCE EDWARD STREET INTO TAXI RANK62.	STREET, LEFT II TI LINK ROAD, PI	ITO IRELAND STREET TAXI RANK AND RETURN ALONG THE SAME ROCEED TO IRELAND STREET TAXI RANK AND RETURN ALONG THE STREET, LEFT INTO R 02 BECOMING M41, RIGHT INTO M4

2		transport Department: Transport Province of KwaZulu-Natal		GAZETTE LGKZNG06-2022-MAY REGION: ALL		
1)	Application Nun	nber: APP0139568	2)	Gazette Number: LGKZNG06-2022-MAY		
3)	Applicant: DLN I ID NO. 81082655 Association: DU		4)	Applicant Address: 105 HIGHLANDS ROAD DURBAN NORTH 4051		
5)	Existing Licence ID NO. 46101852	• Holder: MS MAPHUMULO 210087	6)	Existing Licence Holder Address: 105 HIGHLANDS ROAD DURBAN NORTH KWA-ZULU NATAL 4051		
7)	Type of applicat	ion: DECEASED TRANSFER	8)	Operating Licence Number: LGKZN1403000326		
9)	Vehicle Type: MI	DIBUS	10)	1 X 22 (SEATED) + 0 (STANDING)		
11)	Region: GREAT	ER NORTH				
42.2	STREET BECOM R102 AND PROC	FROM TAXI RANK 55 IN BROOK STREET, RIGHT INTO RUSSELL STREET, RIGHT INTO ALICE STREET BECOMING OLD FORT ROAD, LEFT INTO STANGER STREET BECOMING M4, LEFT ON M43 / WATSON HIGHWAY, LEFT INTO R02, RIGHT INTO MARKET LANE INTO TONGAAT TAXI RANK AND RETURN TO R102 AND PROCEED TO STANGER OR VERULAM TAXI RANK AND RETURN TO DURBAN.				
12.2	21004R22027Q10049654 - DURBAN TO STANGER FROM RANKS 55 IN BROOK STREET, RIGHT INTO RUSSELL STREET, RIGHT INTO ALICE STREET BECOMING OLD FORT ROAD, LEFT INTO STANGER STREET BECOMING NORTHERN FREEWAY MA PROCEEDING TO LEO BOYD HIGHWAY, BECOMING R98, LEFT P445, RIGHT N2, R74, LEFT INTO KING GEORGE ROAD, LEFT INTO BALCOM STREET INTO STANGER TAXI RANK, AND RETURN ALONG THE SAME ROUTE IN REVERSE. FROM RANK 55 IN BROOK STREET, RIGHT INTO RUSSELL STREET, LEFT INTO LEOPOLD STREET BECOMING CANONGATE ROAD, RIGHT TO JOIN N TO SPAGHETTI JUNCTION, TAKE NORTH, LEFT ON R74 PROCEED SAME AS IN 1A TO BALCOM STREET TAXI RANK, STANGER AND RETURN.					
		EY STREET, RIGHT INTO PRINCE EDWARD STREET, I		UTH, LEFT N3, LEFT OLD DUTCH ROAD, BECOMING ALICE STREET, OK STREET TAXI RANK55.		
12.3	FROM RANK 62 I M4, LEFT OFF R ROUTE AS PER I ALTERNATIVE SAME ROUTE AS SAME ROUTE IN FROM TAXI RAN STANGER STRE	AMP ON M41 PROCEED TO R ¹ 102, RIGHT INTO WICK S C BELOW. S SET OUT IN 3A, ALONG M4, LEFT ON M27 / UMDLOT REVERSE. K IN IRELAND STREET, ALONG IRELAND STREET, RI	STREET, LEFT IN I LINK ROAD, PP GHT INTO WICK	TT INTO FIELD STREET, RIGHT INTO OLD FORT ROAD, LEFT INTO ITO IRELAND STREET TAXI RANK AND RETURN ALONG THE SAME ROCEED TO IRELAND STREET TAXI RANK AND RETURN ALONG THE STREET, LEFT INTO R02 BECOMING M41, RIGHT INTO M4 MING LEOPOLD STREET, LEFT INTO GREY STREET, RIGHT INTO		

		transport		GAZETTE	
2		Department:		LGKZNG06-2022-MAY	
4		Transport Province of KwaZulu-Natal		REGION: ALL	
1)	Application Nur	nber: APP0139582	2)	Gazette Number: LGKZNG06-2022-MAY	
3)	Applicant: BB G ID NO. 7904225 Association: SI		4)	Applicant Address: UNIT 6 09 AURORA DRIVE UMHLANGA RIDGE 4019	
5)	Existing Licenc ID NO. 6408060	e Holder: MZ MLAMBO 680088	6)	Existing Licence Holder Address: B985 UMBANDO ROAD KWAMASHU 4359	
7)	Type of applica	tion: NORMAL TRANSFER	8)	Operating Licence Number: LGKZN1403002948	
9)	Vehicle Type: M	INIBUS	10)	1 X 15 (SEATED) + 0 (STANDING)	
11)	Region: GREAT	ER NORTH			
12.1	12.1 2206LS2206RK00047475 - KWAMASHU HOSTEL TO DURBAN CBD FROM KWAMASHU HOSTEL TO A NEW RESIDENTIAL AREA SITUATED NEAR GOAT WORLD, TO DURBAN: FROM KWAMASHU HOSTEL TAXI RANK T LEFT INTO MUSA ROAD THEN RIGHT INTO MALANDELA ROAD AND RIGHT INTO HAVFIELDS ROAD, WHICH LEADS STRAIGHT INTO THE RESIDENT AREA (MOUNT ROYAL) AND RETURN ALONG THE SAME ROUTE, LEFT INTO MALANDELA ROAD, AND JOIN M25 AT N2 FREEWAY BRIDGE TURN RIG INTO N2 FREEWAY SOUTH BOUND. AT E.B.CLOETE JUNCTION TURN LEFT INTO N5 FREEWAY EASTBOUND, PASS TOLLGATE THEN TURN LEFT IN OLD DUTCH ROAD, THEN RIGHT INTO MARKET ROAD AND RIGHT AGAIN INTO LEOPOLD STREET. TURN RIGHT INTO WARWICK AVENUE AND THE LEFT INTO THE TAXI RANK NO253. RETURN ROUTE: FROM RANK NO.253 IN WARWICK AVENUE TURN LEFT INTO WARWICK AVENUE THEN RIGHT ALICE STREET AND RIGHT INTO MARKET ROAD AND RIGHT AGAIN INTO LEOPOLD STREET THEN JOIN CONONGATE ROAD AND PROCEED ALON FREEWAY AND DRIVE BACKWARDS USING THE SAME FOWARD ROWTE.				
12.2	2 22065921004R0049694 - KWA-MASHU A TO DURBAN METRO FROM THE CORNER OF MALANDELA ROAD AND HUNSLETT ROAD, EASTBOUND M25 ON RAMP THEN PROCEED ALONG M25 PASS THE N2 FREEWAY BRIDGE AND TURN RIGHT AND JOIN N2 FREEWAY AND THEN DRIVE ALONG TOWARDS DURBAN USING AN APPROVED ROUTE OF THE ASSSOCIATIC OR CONTINUE ALONG NORTH COAST ROAD. TURN LEFT AT UMGENI BRIDGE AND FOLLOW THE DIRECTION TO R02 CITY CENTRE ROUTE AND JOIN UMGENI ROAD. PASS DURBAN STATION STILL TRAVELLING THE SAME ROUTE AND THEN EITHER: (A) PROCEED TO SOLDIERS WAY AND TURN RIGH OR CONTINUE ALONG NORTH COAST ROAD. TURN LEFT AT UMGENI BRIDGE AND FOLLOW THE DIRECTION TO R02 CITY CENTRE ROUTE AND JOIN UMGENI ROAD. PASS DURBAN STATION STILL TRAVELLING THE SAME ROUTE AND THEN EITHER: (A) PROCEED TO SOLDIERS WAY AND TURN RIG AND JOIN QUEEN STREET THEN DRIVE STRAIGHT UNTIL TURNING RIGHT INTO RUSSELL STREET(B) OR TURN RIGHT INTO LEOPOLD STREET DRIV STRAIGHT UP AND TURN RIGHT INTO WARWICK AVENUE THEN TURN LEFT INTO THE MINIBUS TAXI RANK N0253 WARWICK AVENUE. RETURN ROUTE:FROM RANK NO.253 WARWICK AVENUE TURN LEFT INTO WARWICK AVENUE THEN RIGHT INTO ALICE STREET, THEN EITHER: (A) DRIVE STRAIGHT AND TURN LEFT INTO ALBERT STREET, THEN RIGHT INTO UMGENI ROAD AND THEN DRIVE BACKWARDS USING THE SAME FORWARD ROUTE. (B) OR TURN RIGHT INTO MARKET ROAD THEN RIGHT INTO LEOPOLD STREET AND JOIN CONONGATE ROAD THEN PROCEED ON TO NS FREEWAY. AT E.B.CLOETE JUNCTION PROCEED ALONG NS FREEWAY THEN TURN LEFT INTO M25 AND LEFT AGAIN INTO MALANDELA ROAD THEN DRIVE BACKWARDS TO THE STARTING POINT.				
12.3	2206S92206RK0	0049696 - FROM KWAMASHU HOSTEL TAXI RANK TO R	EDHILL RAILW	AY STATION VIA BRIARDENE AREA:	
	FROM KWAMASHU HOSTEL TURN LEFT INTO MUSA ROAD AND RIGHT INTO MALANDELA ROAD THEN RIGHT AGAIN INTO N25. LEFT INTO INTO R102 PHOENIX & VERULAM TURN OFF, PROCEED ALONG AND TURN RIGHT INTO OLD NORTH COAST ROAD AND DRIVE STRAIGHT ALONG THE ROAD. TU LEFT INTO NORTH COAST ROAD AND THEN RIGHT INTO ARDROSSAN ROAD AND TAKE AN IMMEDIATE LEFT INTO REDHILL RAILWAY STATION AND RETURN ALONG THE FORWARD ROUTE IN REVERSE.				
12.4	2206S92206U800053718 - KWAMASHU HOSTEL TAXI RANK TO SIBAYA CASINO & AND RETURN. FROM KWAMASHU HOSTEL TAXI RANK TURN LEFT INTO MUSA ROAD THEN RIGHT INTO MALANDELA ROAD AND RIGHT INTO M25 KWAMASHU HIGHWAY, AT M2 FREEWAY BRIDGE TURN LEFT INTO N2 FREEWAY NORTHBOUND. AND PROCEED ALONG N2 FREEWAY, TURN LEFT INTO SIBAYA D AND TURN RIGHT INTO SIBAYA CASINO TAXI RANK AND RETURN ALONG FORWARD ROUTE IN REVERSE.			NTO MALANDELA ROAD AND RIGHT INTO №5 KWAMASHU ND PROCEED ALONG № FREEWAY, TURN LEFT INTO SIBAYA DRIVE	
12.5	FROM KWAMAS	0053716 - KWAMASHU HOSTEL TO PINETOWN VIA NE HU HOSTEL TAXI RANK TURN LEFT INTO MUSA ROAD HT INTO THE RESIDENTIAL AREA AND RETURN ALONG	THEN RIGHT I	NTO MALANDELA ROAD AND RIGHT INTO HAYFIELDS ROAD, WHICH OAD (HAYFIELDS ROAD).	
	TURN LEFT AT I PROCEED STRA TURN RIGHT IN	NANDA ROAD OFF RAMP, PROCEED STRAIGHT INTO L AIGHT AND TURN LEFT INTO M32 THEN RIGHT INTO BL	JMGENI ROAD AIR ATHOLL RO	WAY BRIDGE TURN RIGHT INTO Nº FREEWAY SOUTH BOUND. AND TURN RIGHT TOWARDS M9 WESTVILLE NORTH DIRECTION. OAD. CONTINUE ALONG AND TURN LEFT INTO SHEPSTONE ROAD. D, LEFT INTO MOODIE STREET AND THEN RIGHT INTO HILL STREET	
		NG AND TURN LEFT INTO M19 PASS ST JOHN?S AVENU		T AND LEFT INTO M31 OLD MAIN ROAD THEN LEFT INTO M13. NUE ALONG BACK TO THE STARTING POINT USING THE SAME	
12.6	PORWARD ROUTE. 2206S92206P900053717 - KWAMASHU HOSTEL TAXI RANK TO WESTVILLE PRISON. FROM KWAMASHU HOSTEL TAXI RANK TURN LEFT INTO MUSA ROAD THEN RIGHT INTO MALANDELA ROAD AND RIGHT INTO HAYFIELDS ROAD, WHIG LEADS STRAIGHT INTO MOUNT ROYAL RESIDENTIAL AREA. AND RETURN ALONG HAYFIELDS ROAD BACKWARDS THEN TURN LEFT INTO MALANDEL ROAD, AND JOIN M25 AND AT DE FREEWAY BRIDGE TURN RIGHT INTO NE FREEWAY SOUTH BOUND. AT E.B. CLOETE JUNCTION PROCEED RIGHT AND JOIN N3 FREEWAY WESTBOUND TOWARDS WESTVILLE. TURN LEFT INTO SPINE ROAD OFF RAMP, PROCEED ALONG SPINE ROAD AND JOIN SPINE ROAD EXTENSION WHICH LEADS STRAIGHT TO WESTVILLE PRISON.RETURN ROUTE:FROM WESTVILLE PRISON DRIVE BACKWARDS USING THE SAN FORWARD ROUTE AS REFLECTED ABOVE IN THE FORWARD ROUTE TO WESTVILLE PRISON.				

		transport Department: Transport Province of KwaZulu-Natal		GAZETTE LGKZNG06-2022-MAY REGION: ALL			
1)	Application Nur	nber: APP0139592	2)	Gazette Number: LGKZNG06-2022-MAY			
3)		550089 ASIBAMBISANE TAXI OWNERS ASSOCIATION	4)	Applicant Address: PO BOX 93 JOZINI 3969			
5)	Existing Licenc ID NO. 5907195	e Holder: MS SHELEMBE 520086	6)	Existing Licence Holder Address: PO BOX 93 JOZINI KWAZULU- NATAL			
_	T			3969			
7)			8)	Operating Licence Number: LGKZN0603000731 1 X 15 (SEATED) + 0 (STANDING)			
9) 11)	Vehicle Type: M Region: UMKHA		10)	TA 15 (SEATED) + 0 (STAINDING)			
12.1		0050646 - MKUZE TO GUNJINI					
	FROM MKUZE T	AXI RANK TO GUJINI MKUZE P2-8 TURN RIGHT P236 TURN	RIGHT A1	138 GUJINI AND RETURN PICK AND DROP ON THE SAME ROUTES			
12.2	22077Z22077Z00	0050649 - MKUZE TO MHLEKAZI					
	FROM MKUZE T	AXI RANK TO MHLEKAZI MKUZE P-2-8 TURN LEFT D1887 TO	O MHLEKA	ZI AND RETURN BACK TO THE SAME ROUTES PICK AND DROP			
12.3	22077Z22077Z00	0050651 - MKUZE TO VELAKUKHANYA					
		AXI RANK TO VELAKUKHANYA MKUZEN2 TURN LEFT D 464 ICK AND DROP ON THE SAME ROUTES.	TURN RIG	GHT P2-8 TURN LEFT A1160 TURN RIGHT A1153 TO VELUKUKHANYA			
12.4		0050652 - MKUZE TO TSHANENI					
	FROM MKUZE T	AXI RANK TO TSHANENI P2-8 TURN LEFT A 1158 TSHANEN	RETURN	BACK PICK AND DROP ON THE SAME ROUTES.			
12.5	22077Z22077Z00	0050653 - MKUZE TO MAVELA					
	FROM MKUZE T SAME ROUTES.	AXI RANK TO MAVELA STORE P2-8 TURN RIGHT P 236 TUF	RN LEFT D	1823 TO MAVEL AAND RETURN BACK PICK AND DROP ON THE			
12.6		0050656 - MKUZE TO PONGOLA					
12.7	FROM MKUZE TAXI RANK TO PONGOLA MKUZE N2 TO PONGOLA TOWN AND RETURN BACK PICK ON THE SAME ROUTES. 22077Z22077Z20050662 - MKUZE TO EKUHLEHLENI						
	FROM MKUZE T	AXI RANK TO EKUHLEHLEN MKUZE N2 TURN RIGHT P522 CLINIC AND PICK AND DROP ON THE SAME ROUTES.	BHAMBAN	IANA TURN LEFT P443 TO D 1841 TURN LEFT TO D1911			
12.8		0050663 - MKUZE TO MANYISENI					
		O MANYISENI CLINIC MKUZE N2 TURN RIGHT BHAMBANAN PICK AND DROP	IA TURN I	LEFT P443 TO D1841 TO MANYISENI CLINIC AND RETURN TO THE			
12.9	22077Z22079O0	22077Z22079O00050664 - MKUZE TO INGWAVUMA					
		SAME ROUTES .MKUZE TO INGWAVUMA MKUZE N2 RIGHT I		IA TURN LEFT P443 TO INGWAVUMA AND RETURN BACK PICK AND RN LEFT D850 P443 TO INGWAVUMA AND RETURN PICK AND DROP			
12.10	22077Z22079O0	0050665 - MKUZE TO INGWAVUMA					
	FROM MKUZE T		JRN LEFT	D 850 TURN LEFT D1837 TO INGWAVUMA AND RETURN PICK AND			
12.11	22077Z22077Z00	0050666 - MKUZE TO NDUMO					
		AXI RANK TO NDUMO TOWN MKUZE N2 RIGHT P522 BHAM OUTES PICK AND DROP.	BANANA 1	FURN RIGHT P443 TURN LRFT P435 TO NDUMO AND RETURN BACK			
12.12	22077Z22077Z00	0050667 - MKUZE TO HLUHLUWE					
	FROM MKUZE T ROUTES.	AXI RANK TO HLUHLUWE MKUZE N2 TURN LEFT TO HLUHI	UWE AND	D RETURN PICK AND DROP TO MKUZE TAXI RANK AND SAME			
12.13			2 TURN R	102 TO MTUBATUBA AND RETURN PICK AND DROP TO MKUZE TAXI			
12.14	2100DX2100DX0	0050601 - MKUZE TO MBAZWANE					
	FROM MKUZE T THE SAME ROU		TURN RIG	HT TO P444 TO MBAZWANE AND RETURN BACK PICK AND DROP ON			
12.15	FROM MKUZE T THE SAME ROU	TES.	N RIGHT	P444 TO MSELENI D 1885 AND RETURN BACK PICK AND DROP ON			
12.16	22077Z22077Z00	0050622 - MKUZE TO KWAJOBE					
42.47		AXI RANK INTO P2-8 TURN RIGHT P236 TURN RIGHT P444					
12.17)050658 - FROM MKUZE TAXI RANK TO KWASIKHEMELE MI WASIKHEMELELE AND TURN PICK AND DROP TO MKUZE "		⁻ URN RIGHT P522 TURN RIGHT P449 LEFT D9 TURN D1834 AND GO K SAME ROUTES.			



transport

Department: Transport **Province of KwaZulu-Natal**

GAZETTE LGKZNG06-2022-MAY

REGION: ALL

12.18 22077Z22077Z00050669 - MKUZE TO EMPANGENI

	FROM MKUZE TAXI RANK TO EMPANGENI MKUZE TAXI RANK EAGLE TO N2 R34 EMPANGENI STATION AND EMPANGENI TO NKWALINI R93 RETURN PICK AND DROP TO MKUZE TAXI RANK AND SAME ROUTES.
12.19	22077Z22077Z00050670 - MKUZE TO KWANGWANASE
	FROM MKUZE TAXI RANK TO KWANGWANASE, MKUZE N2 TURN RIGHT P522 BHAMBANANA TURN RIGHT TO KWANGWANASE AND RETURN BACK PICK AND DROP ON THE ROUTES.
12.20	22077Z22077Z00050671 - MKUZE TO JOZINI
	FROM MKUZE TAXI RANK TO JOZINI MKUZE P2-8 TURN RIGHT P236 TURN LEFT P449 TURN LEFT P522 TO JOZINI TOWN RETURN BACK PICK AND DROP ON THE SAME ROUTES.
12.21	22077Z1205GJ10054689 - MKHUZE TO CARLTONVILLE
	FROM MKUZE TURN LEFT KELBE ROAD TURN RIGHT EAGLE ROAD TO RIGHT TO KINGFISH ROADTURN RIGHT NO STRAIGHT TO PONGOLA, PIET RETIEF ERMELO, TURN RIGHT EAGLE ROAD TO RIGHT TO KINGFISHER TURN RIGHT TO R23 TURN LEFT TO R21.
12.22	22077Z1205GJ10054691 - MKUZE TO JOHANNESBURG
	FROM APPROVED TAXI RANK IN MKUZE TURN LEFT KLEBE ROAD TURN RIGHT EAGLE ROAD TURN RIGHT TO KINGFISHER TURN TO N2 STRAIGHT TO PONGOLA, PIET RETIEF, EMELO TURN RIGHT P23 TURN LEFT R21 TURN RIGHT R11 TURN LEFT MURRAY STREET P29 TO BETHAL, TURN LEFT R29 TRIOCHARD KINROS ALENDRA, AND SPRINGS N17 TURN RIGHT YYFDELAAN R29, TURN RIGHT R51 PAUL KRUGER HOOFWEG TURN, LEFT TO BENONI R29 TURN LEFT TO VOORTREKKER STRAIGHT TO BENONI TAXI RANK TURN, TO PIANTATION STREET M2, TURN LEFT TO RISSIK TURN RIGHT DIVILLERS TO PARK CITY IN JOHANNESBURG OR TURN LEFT JEOXLOVO, TURN LEFT TO WOLMARNE AND TURN LEFT HARRISION TO DEVILLERS TO PARK CITY IN JOHANNESBURG AND RETURN.

		transport Department: Transport Province of KwaZulu-Natal		GAZETTE LGKZNG06-2022-MAY REGION: ALL	
1)	Application Nur	nber: APP0139601	2)	Gazette Number: LGKZNG06-2022-MAY	
3)	Applicant: NE C ID NO. 68061204	WABE	4)	Applicant Address: PO BOX 244 MKUZE 3965	
	Existing Licenc ID NO. 5607115	e Holder: DB QWABE 735083	6)	Existing Licence Holder Address: PO BOX 244 MKUZE KWAZULU-NATAL 3965	
7)	Type of applicat	tion: DECEASED TRANSFER	8)	Operating Licence Number: LGKZN0603000445	
9)	Vehicle Type: M	INIBUS	10)	1 X 15 (SEATED) + 0 (STANDING)	
11)	Region: UMKHA	NYAKUDE			
12.1	22077Z22077Z00	0050646 - MKUZE TO GUNJINI			
	FROM MKUZE T	AXI RANK TO GUJINI MKUZE P2-8 TURN RIGHT P236 TU	IRN RIGHT A1	138 GUJINI AND RETURN PICK AND DROP ON THE SAME ROUTES	
12.2	22077Z22077Z00	0050649 - MKUZE TO MHLEKAZI			
			7 TO MHLEKA	ZI AND RETURN BACK TO THE SAME ROUTES PICK AND DROP	
12.3		0050651 - MKUZE TO VELAKUKHANYA			
		AXI RANK TO VELAKUKHANYA MKUZEN2 TURN LEFT D CK AND DROP ON THE SAME ROUTES.	464 TURN RIC	GHT P2-8 TURN LEFT A1160 TURN RIGHT A1153 TO VELUKUKHANYA	
12.4	22077Z22077Z00	0050652 - MKUZE TO TSHANENI			
	FROM MKUZE T	AXI RANK TO TSHANENI P2-8 TURN LEFT A 1158 TSHAN	IENI RETURN	BACK PICK AND DROP ON THE SAME ROUTES.	
12.5	22077Z22077Z00	0050653 - MKUZE TO MAVELA			
	FROM MKUZE T SAME ROUTES.	AXI RANK TO MAVELA STORE P2-8 TURN RIGHT P 236	TURN LEFT D	1823 TO MAVEL AAND RETURN BACK PICK AND DROP ON THE	
12.6	22077Z22077Z00	0050656 - MKUZE TO PONGOLA			
		AXI RANK TO PONGOLA MKUZE N2 TO PONGOLA TOWN	N AND RETUR	N BACK PICK ON THE SAME ROUTES.	
12.7	FROM MKUZE T	1050662 - MKUZE TO EKUHLEHLENI AXI RANK TO EKUHLEHLENI MKUZE N2 TURN RIGHT PE NING AND DIGK AND DOOD ON THE SAME DOUTES	522 BHAMBAN	ANA TURN LEFT P443 TO D 1841 TURN LEFT TO D1911	
12.8		CLINIC AND PICK AND DROP ON THE SAME ROUTES.			
		O MANYISENI CLINIC MKUZE N2 TURN RIGHT BHAMBAI PICK AND DROP	NANA TURN L	EFT P443 TO D1841 TO MANYISENI CLINIC AND RETURN TO THE	
12.9	22077Z22079O0	0050664 - MKUZE TO INGWAVUMA			
		SAME ROUTES .MKUZE TO INGWAVUMA MKUZE N2 RIGI		A TURN LEFT P443 TO INGWAVUMA AND RETURN BACK PICK AND IN LEFT D850 P443 TO INGWAVUMA AND RETURN PICK AND DROP	
12.10	22077Z22079O0	0050665 - MKUZE TO INGWAVUMA			
	FROM MKUZE T DROP ON THE S		2 TURN LEFT	D 850 TURN LEFT D1837 TO INGWAVUMA AND RETURN PICK AND	
12.11	22077Z22077Z00	0050666 - MKUZE TO NDUMO			
	TO THE SAME R	OUTES PICK AND DROP.	iambanana t	URN RIGHT P443 TURN LRFT P435 TO NDUMO AND RETURN BACK	
12.12	22077Z22077Z00	0050667 - MKUZE TO HLUHLUWE			
	ROUTES.		UHLUWE AND	RETURN PICK AND DROP TO MKUZE TAXI RANK AND SAME	
12.13	FROM MKUZE T RANK AND SAM	E ROUTES.	ON2 TURN R	102 TO MTUBATUBA AND RETURN PICK AND DROP TO MKUZE TAXI	
12.14	2100DX2100DX0	0050601 - MKUZE TO MBAZWANE			
	THE SAME ROU	TES.	44 TURN RIG	HT TO P444 TO MBAZWANE AND RETURN BACK PICK AND DROP ON	
12.15	FROM MKUZE T THE SAME ROU	TES.	TURN RIGHT	P444 TO MSELENI D 1885 AND RETURN BACK PICK AND DROP ON	
12.16	22077Z22077Z00	0050622 - MKUZE TO KWAJOBE			
				HT D820 TO KWAJOBE AND RETURN BACK AND DROP.	
12.17	STRAIGHT TO K	WASIKHEMELELE AND TURN PICK AND DROP TO MKU		URN RIGHT P522 TURN RIGHT P449 LEFT D9 TURN D1834 AND GO (SAME ROUTES.	
12.18	22077Z22077Z00050669 - MKUZE TO EMPANGENI FROM MKUZE TAXI RANK TO EMPANGENI MKUZE TAXI RANK EAGLE TO N2 R34 EMPANGENI STATION AND EMPANGENI TO NKWALINI 1393 RETURN PICK AND DROP TO MKUZE TAXI RANK AND SAME ROUTES.				
L					



GAZETTE

LGKZNG06-2022-MAY **REGION: ALL**

12.19 22077Z22077Z00050670 - MKUZE TO KWANGWANASE

	FROM MKUZE TAXI RANK TO KWANGWANASE, MKUZE № TURN RIGHT P522 BHAMBANANA TURN RIGHT TO KWANGWANASE AND RETURN BACK PICK AND DROP ON THE ROUTES.			
12.20	22077Z22077Z00050671 - MKUZE TO JOZINI			
	FROM MKUZE TAXI RANK TO JOZINI MKUZE P2-8 TURN RIGHT P236 TURN LEFT P449 TURN LEFT P522 TO JOZINI TOWN RETURN BACK PICK AND DROP ON THE SAME ROUTES.			
12.21	2100DX2206YH10129557 - MKUZE TO MANGQUNGUBEZANA			
	FROM MKUZE TAXI RANK TO MANGQUNGUBEZANA TURN LEFT KLEBE ROAD EAGLE AVE TURN LEFT TO KINGFISHER ROAD TURN LEFT TO P3 TURN LEFT TO D 1887 PICK AND DROP AND RETURN TO THE SAME ROUTE.			
12.22	2100DX2100DX00140232 - MKUZE TO MANABA FROM MKUZE TAXI RANK, TURN LEFT KLEBE ROAD, TURN RIGHT EAGLE AVE, TURN LEFT KINGFISHER, TURN LEFT 12-8 TURN TO P236, TURN RIGHT TO P444, TURN LEFT D1882, PICK AND DROP AND RETURN ON THE SAME ROUTE.			
12.23	2100DX2100DX00140233 - MKUZE TO EMKHONJENI			
	FROM MKUZE TAXI RANK TO EMKHONJENI, TURN LEFT KLEBE ROAD, TURN RIGHT EAGLE AVE, TURN RIGHT KINGFISHER, TURN RIGHT M2, TURN RIGHT P522, TURN RIGHT P449, 7KM PICK AND DROP AND RETURN ON THE SAME ROUTE.			
12.24	2100DX2100DX00140234 - MKUZE TO EKUKHANYENI			
	FROM MKUZE TAXI RANK, TURN LEFT KLEBE ROAD, TURN RIGHT EAGLE AVE, TURN RIGHT KINGFISHER, TURN RIGHT № TURN RIGHT P522, TURN LEFT P443 TO BHAMBANANA, TURN RIGHT P443D1842, PICK AND DROP AND RETURN ON THE SAME ROUTE.			
12.25	2100DX1205D010140236 - MKUZE TO GERMISTON			
	FROM MKUZE TAXI RANK, TURN LEFT KLEBE ROAD, TURN RIGHT EAGLE AVE, TURN RIGHT KINGFISHER, TURN RIGHT STRAIGHT TO PONGOLA, PIET RETIEF, ERMELO TURN RIGHT R23, TURN LEFT MURRAY STREET R29 TO BETHAL, TRICHARD, KINROSS, LEANDRA R51 PAUL KRUGER, HOUFWEG TURN LEFT TO VOORTREKKER, TO BENONI RANK TURN LEFT TO R21, OR R17 TO GERMISTON TAXI RANK AND RETURN ON THE SAME.			
12.26	2100DX2100DX00140237 - MKUZE TO NQUTSHINI			
	MKUZE TAXI RANK TO NQUTSHINI TURN LEFT KLEBE, TURN RIGHT EAGLE AVE, TURN RIGHT KINGFISHER, TURN LEFT 12 TURN, R22 TURN RIGHT D675, PICK AND DROP AND RETURN ON THE SAME ROUTE			
12.27	2100DX2100M110140238 - MKUZE TO VRYHEID FROM MKUZE TAXI RANK, TURN LEFT KLEBE ROAD, TURN EAGLE AVE, TURN RIGHT №, TURN LEFT R69, TURN LEFT R66,TURN RIGHT TO TAXI RANK AND RETURN ON THE SAME ROUTE.			
12.28	2100DX2100DX00140242 - MKUZE TO EKUHLEHLENI FROM MKUZE TAXI RANK TO EKUHLEHLENI MKUZE N2, TURN RIGHT P522, BHAMBANANA TURN P443 TO D1841 TURN LEFT TO D1911, EKUHLEHLENI CLINIC AND PICK AND DROP OFF ON THE SAME ROUTES.			
12.29	2100DX21004R10140243 - MKUZE TO DURBAN			
	FROM MKUZE TAXI RANK TURN RIGHT EAGLE ROAD, TURN LEFT N2, TURN RIGHT TO EMPANGENI, MTHUNZINI, GINGINDLOVU, STANGER, UMHLALI, SHAKASKRAAL, TONGAAT, VERULAM, MOUNT EDGECOMBE, AVOCA TO DURBAN AND RETURN			
12.30	2100DX61009S10140245 - MKUZE RURAL TO KLERKSDORP FROM APPRPOVED TAXI RANK IN MKUZE, TURN LEFT KLEBE ROAD, TURN RIGHT EAGLE ROAD, TO RIGHT TO KINGFISHER, TURN RIGHT N2, STRAIGHT TO PONGOLO, PIET-RETIEF, ERMELO TURN RIGHT TO R23, TURN LEFT TO R21, TURN RIGHT TO R11, TURN LEFT TO MURRAY STREET, R29 TO BETHAL, TURN LEFT TO R29, TRIOCHARD, KINROSE ALENDRA TURN LEFT TO R50, TURN RIGHT TO N17, TURN LEFT TO N3, TURN LEFT TO N12, TURN LEFT TO ANDERSON.			
12.31	2100DX7100MF10129538 - MKUZE TO NONGOMA FROM MKUZE TAXI RANK TO NONGOMA TURN LEFT TO KLEBE ROAD TURN RIGHT TO EAGLE AVE TURN RIGHT TO KINGFISHER ROAD CROSS 12 R618 TURN RIGHT TO R66 TO NONGOMA PICK AND DROP AND RETURN TO THE SAME ROUTE.			
12.32	2100DX11008Z10129551 - MKUZE TO ULUNDI FROM MKUZE TAXI RANK TO ULUNDI TURN LEFT TO KLEBE ROAD, TURN RIGHT TO EAGLE AVE, TURN RIGHT TO KINGFISHER CROSS 12 TO R618 TURN RIGHT TO R66 TO ULUNDI, PICK AND DROP AND RETURN TO THE SAME ROUTE.			
12.33	2100DX11008Z10129553 - MKUZE TO HLABISA			
	FROM MKUZE TAXI RANK TO HLABISA TAXI RANK TURN LEFT KLEBE ROAD TURN RIGHT TO EAGLE AVE TURN RIGHT TO KINGFISHER ROAD TURN LEF TO N2 TURN RIGHT TO P450 TURN LEFT TO P470 TURN LEFT TO P235/2 TURN RIGHT TO HLABISA TAXI RANK PICK AND DROP AND RETURN TO THE SAME ROUTE.			
12.34	2100DX21004R10129555 - MKUZE TO MASHAVANE FROM MKUZE TAXI RANK TO MASHAVANE TURN LEFT TO KLEBE ROAD TURN RIGHT TO EAGLE AVE TURN RIGHT TO KINGFISHER TURN RIGHT TO M TURN RIGHT TO P522 TURN LEFT TO P522 TURN LEFT TO P443 TURN RIGHT D 1842 PICK AND DROP AND RETURN TO THE SAME ROUTE.			
12.35	2100DX61009S10129556 - MKUZE TO NDONSA FROM MKUZE TAXI RANK TO NDONSA TURN LEFT TO KLEBE ROAD TURN RIGHT TO EAGLE AVE TURN RIGHT TO KINGFISHER ROAD TURN RIGHT TO B TURN RIGHT TO P522 TURN RIGHT TO P449 PICK AND DROP AND RETURN TO THE SAE ROUTE.			
12.36	2100DX2100DX00140224 - MKUZE TO BIVA			
	FROM MKUZE TAXI RANK TO BIVA TURN LEFT KLEBE ROAD TURN RIGHT EAGLE AVE TURN RIGHT KINGFISHER TURN RIGHT 🛛 TURN RIGHT P522 TURN P522 TURN P449 TURN LEFT D9 TURN RIGHT D21 STRAIGHT TO BIVA PICK & DROP AND RETURN ON THE SAME ROUTE.			
12.37	2100DX2100DX00140225 - MKUZE TO GOLELA FROM MKUZE TAXI RANK TO GOLELA TURN LEFT KLEBE ROAD, TURN RIGHT TO EAGLE TURN AVE, TURN RIGHT TO KINGFISHER, TURN RIGHT 12 , TURN RIGHT TO GOLELA PICK AND DROP OFF AND RETURN ON THE SAME ROUTE.			
12.38	2100DX2100JU10140226 - MKUZE TO STANGER FROM MKUZE TAXI RANK TO STANGER TURN LEFT KLEBE ROAD TURN RIGHT EAGLE AVE TURN RIGHT KINGFISHER TURN LEFT 12 TURN RIGHT R102 A EMPANGENI, MTUNZINI, GINGINDLOVU, MANDENI TO MANDENI TO STANGER TAXI RANK AND RETURN ON THE SAME ROUTE.			
12.39	2100DX2100DX00140227 - MKUZE TO MABUYAKHULU			
	FROM MKUZE TAXI RANK, TURN LEFT KLEBE ROAD, TURN RIGHT EAGLE AVE TURN, RIGHT KINGFISHER TURN RIGHT, 12 TURN RIGHT P522, TURN LEFT P443 TO MABUYAKHULU AND RETURN ON THE SAME ROUTE.			

transport

Department: Transport **Province of KwaZulu-Natal**

GAZETTE LGKZNG06-2022-MAY

REGION: ALL

12.40 2100DX2100DX00140229 - MKUZE TO MABIBI

	FROM MKUZE TAXI RANK, TURN LEFT KLEBE ROAD TURN RIGHT EAGLE AVE, TURN LEFT KINGFISHER TO 12-8, TURN RIGHT TO P23 TURN RIGHT TO P444 TURN LEFT TO R22 TURN RIGHT TO D1850 TO MABIBI PICK AND DROP AND RETURN ON THE SAME ROUTE.
12.41	2100DX2100DX00140230 - MKUZE TO EBUHLENI FROM MKUZE TAXI RANK TO EBUHLENI TURN LEFT KLEBE ROAD TURN RIGHT EAGLEAVE TURN RIGHT KINGFISHER CROSS N2 TO R618 TURN LEFT D180 TURN RIGHT TOD240 TURN RIGHT D1812 PICK AND DROP AND RETURN ON THE SAME ROUTE.
12.42	2100DX5100KO10140231 - MKUZE TO THABAZIMBI FROM MKUZE TAXI RANK TAXI RANK, TURN LEFT KLEBE ROAD, TURN RIGHT EAGLE AVE, TURN RIGHT KINGFISHER, TURN RIGHT M2. JOIN N17 TURN RIGHT BETHAL R545 TURN LEFT N4 TURN RIGHT N1 TURN LEFT N4 TURNRIGHT R511 TURN R510 TURN RIGHT ELAND STREET, TURN LEFT TO VANDEEJJL, TURN RIGHT TO THABAZIMBI TAXI RANK AND RETURN ON THE SAME ROUTE FROM MKUZE TAXI TO PRETORIA TAXI RANK, TURN LEFT KLEBE ROAD, TURN RIGHT EAGLE AVE, TURN RIGHT KINGFISHER, TURN RIGHT M2 JOIN N17 R545, TURN LEFT N4 JOIN M2 TURN RIGHT VENDEN STREET, TURN RIGHT TURN RIGHT IN PRETORIA TAXI RANK AND RETURN ON THE SAME ROUTE.
12.43	2100DX7100MF10140247 - MKUZE RURAL TO WELKOM FROM APPROVED TAXI RANK IN MKUZE TO WELKOM, TURN LEFT KLEBE ROAD, TURN EAGLE ROAD, TURN RIGHT TO R1, TURN LEFT TO MURRAY STREET R29, BETHAL TRICHARD KINROSS, ALENDRA, DEVON, SPRING N17 TURN LEFT TO N3, TURN LEFT TO N12 CARLTONVILLE, POTCHEFSTROOM TO WELKOM RANK AND RETURN.
12.44	2100DX11008Z10140246 - NDUMO TO JOHANNESBURG
	TURN LEFT TO P443, TURN RIGHT TO D 1841 MANYISENI STRAIGHT TURN LEFT TO P443, TURN BHAMBANANA, TURN RIGHT P522 TO JOZINI NKONKONI, TURN RIGHT TO N2 PONGOLA, PIET EMELO TURN RIGHT TO R23, TURN RIGHT TO R23, TURN LEFT TO MURRAY STREET, R29 TO BETHAL, TRICHARD, KINROSE DEVON SPRINGS, TURN RIGHT R51, PAUL KRUGER HOOFWEG, TURN LEFT TO VOORTREKKER TO BENONI RANK, TURN LEFT TO R21 TO BOKSBURG TURN RIGHT TO 29, OR N17 TO GERMANY TAXI RANK, TURN TO LEFT PLANTATION STREET N2 TO JOHANNESBURG, TURN LEFT RISSIK AND TURN RIGHT TO DEVILLIERS TO PARK CITY AND RETURN,OR TURN TO JOE SLOVO TURN LEFT TO WOLMARANE TURN LEFT TC HARRISON TURN LEFT TO DEVILLIERS TO PARK CITY AND RETURN.
12.45	22077Z1205GJ10054689 - MKHUZE TO CARLTONVILLE
	FROM MKUZE TURN LEFT KELBE ROAD TURN RIGHT EAGLE ROAD TO RIGHT TO KINGFISH ROADTURN RIGHT N2 STRAIGHT TO PONGOLA, PIET RETIEF ERMELO, TURN RIGHT EAGLE ROAD TO RIGHT TO KINGFISHER TURN RIGHT TO R23 TURN LEFT TO R21.
12.46	22077Z1205GJ10054691 - MKUZE TO JOHANNESBURG
	FROM APPROVED TAXI RANK IN MKUZE TURN LEFT KLEBE ROAD TURN RIGHT EAGLE ROAD TURN RIGHT TO KINGFISHER TURN TO N STRAIGHT TO PONGOLA, PIET RETIEF, EMELO TURN RIGHT R23 TURN LEFT R21 TURN RIGHT R11 TURN LEFT MURRAY STREET R29 TO BETHAL, TURN LEFT R29 TRIOCHARD KINROS ALENDRA, AND SPRINGS N17 TURN RIGHT VYFDELAAN R29, TURN RIGHT R51 PAUL KRUGER HOOFWEG TURN, LEFT TO BENONI R29 TURN LEFT TO VOORTREKKER STRAIGHT TO BENONI TAXI RANK TURN, TO PIANTATION STREET M, TURN LEFT TO RISSIK TURN RIGHT DIVILLERS TO PARK CITY IN JOHANNESBURG OR TURN LEFT JEOXLOVO, TURN LEFT TO WOLMARNE AND TURN LEFT HARRISION TO DEVILLERS TO PARK CITY IN JOHANNESBURG AND RETURN.

		transport		GAZETTE
2		Department: Transport		LGKZNG06-2022-MAY
~		Province of KwaZulu-Natal		REGION: ALL
1)	Application Num	nber: APP0139685	2)	Gazette Number: LGKZNG06-2022-MAY
3)	Applicant: DLN I ID NO. 81082655 Association: DU		4)	Applicant Address: 105 HIGHLANDS ROAD DURBAN NORTH 4061
5)	Existing Licence ID NO. 46101852	e Holder: MS MAPHUMULO 210087	6)	Existing Licence Holder Address: 105 HIGHLANDS ROAD DURBAN NORTH KWA-ZULU NATAL 4051
7)	Type of applicat	tion: DECEASED TRANSFER	8)	Operating Licence Number: LGKZN1403002451
9)	Vehicle Type: MI		10)	1 X 16 (SEATED) + 0 (STANDING)
11)	Region: GREAT	ER NORTH		
12.1	FROM TAXI RAN STREET BECOM		NTO RIO2, RIGHT II	ALICE STREET BECOMING OLD FORT ROAD, LEFT INTO STANGER NTO MARKET LANE INTO TONGAAT TAXI RANK AND RETURN TO AN.
12.2	21004R22027Q10	0049654 - DURBAN TO STANGER		
	STREET BECOM		O BOYD HIGHWA	CE STREET BECOMING OLD FORT ROAD, LEFT INTO STANGER Y, BECOMING F398, LEFT P445, RIGHT N2, R74, LEFT INTO KING RN ALONG THE SAME ROUTE IN REVERSE.
				OLD STREET BECOMING CANONGATE ROAD, RIGHT TO JOIN 10 TO BALCOM STREET TAXI RANK, STANGER AND RETURN.
		IK IN BALCOM STREET (STANGER) RIGHT INTO 174, EY STREET, RIGHT INTO PRINCE EDWARD STREET,		JTH, LEFT N3, LEFT OLD DUTCH ROAD, BECOMING ALICE STREET, DK STREET TAXI RANK55.
12.3	21004R2206U200	0049656 - DURBAN TO VERULAM		
		AMP ON M41 PROCEED TO R102, RIGHT INTO WICK		T INTO FIELD STREET, RIGHT INTO OLD FORT ROAD, LEFT INTO TO IRELAND STREET TAXI RANK AND RETURN ALONG THE SAME
	ALTERNATIVE SAME ROUTE AS SAME ROUTE IN		TI LINK ROAD, PR	COCEED TO IRELAND STREET TAXI RANK AND RETURN ALONG THE
	STANGER STRE			STREET, LEFT INTO R02 BECOMING M41, RIGHT INTO M4 MING LEOPOLD STREET, LEFT INTO GREY STREET, RIGHT INTO

		transport Department: Transport Province of KwaZulu-Natal		GAZETTE LGKZNG06-2022-MAY REGION: ALL
4	Application Num	nber: APP0139687		Gazette Number: LGKZNG06-2022-MAY
1) 3)	Applicant: L SIN ID NO. 66052702	IGH	2) 4)	Applicant Address: 3 CORNMANOR CRESCENT TRENANCE PARK PHOENIX 4068
5)	Existing Licence ID NO. 6605135 ⁻	e Holder: MH ISMAIL 144087	6)	Existing Licence Holder Address: 330 PEREDCLIFFE DRIVE VERULAM 4339
7)	Type of applicat	tion: NORMAL TRANSFER	8)	Operating Licence Number: LGKZN1403002772
9) 11)	Vehicle Type: M Region: GREAT		10)	1 X 15 (SEATED) + 0 (STANDING)
12.1	FROM PHOENIX PHOENIX HIGHV PASSENGERS, I UP PASSENGER	VAY, PICK UP PASSENGERS, RIGHT TO LONG BURY, PICK LEFT TO FERNHAM DRIE, PICK UP PASSENGERS INTO INE	CUP PASSE DUSTRIAL I IGHT TO P	EFT TO LONGCROFT ROAD, PICK UP PASSENGERS, RIGHT TO ENGERS, CROSS PHOENIX HIGHWAY TO LENHAM DRIVE PICK UP PARK DRIVE PICK UP PASSENGERS LEFT TO HUNSLET DRIVE PICK HOENIX HIGHWAY, PICK UP PASSENGERS TO HILLHEAD DRIVE
12.2	KZPRERC2759447 - INNER CIRCLE UNIT 1, 2, 3, 4, 7 AND 8 FROM PHOEMIX TAXI RANK NO.86, LEFT TO LONGCROFT PICK UP PASSENGERS, RIGHT TO PHOENIX HIGHWAY PICK UP PASSENGERS, RIGHT TO RIDGECRORT DRIVE PICK UP PASSENGERS, RIGHT TO LONGBURRY DRIVE PICK UP PASSENGERS, LEFT TO CROFTBURY DRIVE PICK UP PASSENGERS, LEFT TO EASTBURY DRIVE PICK UP PASSENGERS, RIGHT TO WHITE HOUSE SHOPPING CENTRE. FROM WHITE HOUSE SHOPPING CENTRE INTO R103 LEFT INTO PHOENIX HIGHWAY, LEFT TO GREENBURY DRIVE, LEFT TO DALEVIEW DRIVE, LEFT TO STONEBRIDGE DRIVE, LEFT RISEGATE DRIVE, LEFT TO ASTONEBRIDGE DRIVE AGAIN, RIGHT TO GREENBURY DRIVE, LEFT TO TOWER ROAD, LEFT TO CARDINAL ROAD, RIGHT STONEBRIDGE DRIVE, LEFT TO ACARA STREET, LEFT TO STONEBRIDGE DRIVE, LEFT TO PHOENIX HIGHWAY, RIGHT TO PANDORA INTO PHOENIX PLAZA TAXI RANK NO.86.			
12.3	FROM PHOENIX PASSENGERS, I UP PASSENGER INDUTRIAL PAR TO CRANBROOI	NTO LENHAM DRIVE PICK UP PASSENGERS, LEFT TO WH IS AND RETURN AT THE CLINIC, PICK UP PASSENGERS, L K PICK UP PASSENGERS RIGHT TO PHOENIX HIGHWAY P C DRIVE PICK UP PASSENGERS, RIGHT TO ROCKFORD DI	CROFT PIC IETSTONE IEFT TO FE ICK UP PA RIVE, LEFT	K UP PASSENGERS, RIGHT TO LONGBURY DRIVE PICK UP DRIVE, PICK UP PASSENGERS, LEFT TO BROOKSTONE DRIVE PICK RNHAM DRIVE PICK UP PASSENGERS, LEFT TO PHOENIX SSENGERS LEFT TO CLAYFIELD DRIVE PICK UP PASSENGERS, LEF TO REDBURY DRIVE, LEFT TO RUSTON PLACE PICK UP INTO WHITE HOUSE AND RETURN ON THE SAME ROUTE.
12.4	KZPRERC2759545 - INNER CIRCLE UNTI 13, 14, 15 AND 16 FROM PHOENIX PLAZA TAXI RANK NO86, RIGHT TO PANDORA STREET PICK UP PASSENGERS, RIGHT TO PHATHEON STREET PICK UP PASSENGER RIGHT TO J G CHAMPION DRIVE PICK UP PASSENGERS, RIGHT TO BRAISFORD AVENUE PICK UP PASSENGERS INT TATFORD AVENUE PICK UP PASSENGERS, LEFT TO RUEFORD AVENUE PICK UP PASSENGERS, LEFT TO SUNFORD AVENUE PICK UP PASSENGERS, RIGHT TO LENHAM DRIVE PI UP PASSENGERS, LEFT TO NORTHCROFT AVENUE PICK UP PASSENGERS LEFT TO AVELEN CRESCENT PICK UP PASSENGERS RIGHT TO NEDLEN ROAD PICK UP PASSENGERS, RIGHT TO ESLEEN CRESCENT PICK UP PASSENGERS LEFT TO AVELEN CRESCENT PICK UP PASSENGERS RIGHT TO NEDLEN ROAD PICK UP PASSENGERS, RIGHT TO RESCENT PICK UP PASSENGERS LEFT TO NORTHCROFT DRIVE PICK UP PASSENGERS, LEFT TO WESTHAM DRIVE, PICK UP PASSENGERS RIGHT TO RUFFLEEN ROAD PICK UP PASSENGERS, LEFT TO IVERHAM DRIVE PICK UP PASSENGERS RIGHT TO CHIPPENHAM ROAD, PICK UP PASSENGERS RIGHT TO HEXHAM ROAD, PICK UP PASSENGERS, LEFT TO IVERHAM ROAD, PICK UP PASSENGERS RIGHT TO CHIPPENHAM ROAD PICK UP PASSENGERS RIGHT TO WESTHAM ROAD, PICK UP PASSENGERS RIGHT TO KAVAMAMBA STORES RIGHT TO CHIPPENHAM ROAD PICK UP PASSENGERS RIGHT TO HEXHAM ROAD, PICK UP PASSENGERS LEFT TO NOROKSPERN ROAD, PICK UP PASSENGERS RIGHT TO HEXHAM ROAD, PICK UP PASSENGERS RIFT TO HEXHAM ROAD, PICK UP PASSENGERS LEFT TO HEXHAM ROAD, PICK UP PASSENGERS LEFT TO HEXHAM ROAD, PICK UP PASSENGERS RIFT TO HEXHAM ROAD, PICK UP PASSENGERS LEFT TO HEXHAM ROAD, PICK UP PASSENGERS RIFT TO HEXHAM ROAD, PICK UP PASSENGERS RIFT TO HEXHAM ROAD, PICK UP PASSENGERS RIFT TO HEXHAM ROAD, PICK UP PASSENGERS LEFT TO HEXHAM PICK UP PASSENGERS RIGHT TO JG CHAMPION			
12.5	FROM PHOENIX LEFT TO HANNA PASSENGERS, I DRIVE PICK UP CANEHAVEN DR	VFORD DRIVE PICK UP PASSENGERS, RIGHT TO CANEHA LEFT TO PALMVIEW DRIVE PICK UP PASSENGERS, RIGHT PASSENGERS LEFT TO PALMVIEW DRIVE PICK UP PASSE	CUP PASS VEN DRIVE TO TRENA NGERS RI PICK UP F	ENGERS, RIGHT TO PHOENIX HIGHWAY PICK UP PASSENGERS, PICK UP PASSENGERS, RIGHT TO JG CHAMPION DRIVE PICK UP INCE PARK DRIVE PICK UP PASSENGERS, LEFT TO CENTRAL PARK GHT TO JG CHAMPION DRIVE PICK UP PASSENGERS, LEFT TO PASSENGERS RIGHT TO PHOENIX HIGHWAY PICK UP PASSENGERS PHOENIX PLAZA.
12.6	FROM PHOENIX UP PASSENGER DRIVE PICK UP HANNAFORD DF LEFT TO CARDH TO TENANCE P/ PASSENGERS, I PICK UP PASSE	IS RIGHT TO CHARTFORD DRIVE PCICK UP PASSENGERS PASSENGERS, RIGHT TO ALLENFORD DRIVE PICK UP PA: RIVE PICK UP PASSENGERS, LEFT TO CANEHAVEN DRIVE IAM DRIVE AND RETURN ON CARDHAM DRIVE TO JOIN CI ARK DRIVE PICK UP PASSENGERS, RIGHT TO CENTRAL P RIGHT TO CRESTBROOK DRIVE PICK UP PASSENGERS, LI	NDORA R S, RIGHT T SSENGER E PICK UP F RESTBROC ARK DRIVE EFT TO BR GERS, RIGH	DAD PICK UP PASSENGERS RIGHT TO PHARTHENON STREET PICK O CHARTFORD DRIVE PICK UP PASSENGERS, LEFT TO SUNFORD S, LEFT TO DIPSIDE ROAD PICK UP PASSENGERS, LEFT TO PASSENGERS, INTO BROOKDALE DRIVE PICKUP PASSENGERS, S N DRIVE, LEFT TO PALMVIEW DRIVE PICK UP PASSENGERS LEFT E PICKUP PASSENGERS, RIGHT TOPALMVIEW DRIVE PICKUP OOKDALE DRIVE PICK UP PASSENGERS TO CANEHAVEN DRIVE HT TO PHOENIX HIGHWAY, PICK UP PASSENGERS, LEFT TO NIX PLAZA.
12.7	FROM PHOENIX HIGHWAY PICK RUDMORE DRIV LEFT TO JG CH/ PASSENGERS, I	UP PASSENGERS, LEFT TO STANMORE DRIVE PICK UP P. TE PICK UP PASSENGERS, LEFT TO FORESTHAVEN DRIVE AMPION PICK UP PASSENGERS, LEFT TO CANEHAVEN DR LEFT TO CANEHAVEN DRIVE PICK UP PASSENGERS, LEFT PASSENGERS, RIGHT TO PHOENIX HIGHWAY, PICK UP PA	ASSENGER PICK UP R RIVE PICK U T TO FORE	TO PARTHENON PICK UP PASSENGERS, RIGHT TO PHOENIX RS, LEFT TO GROVE END DRIVE PICK UP PASSENGERS, LEFT TO PASSENGERS, RIGHT TO VIEWHAVEN DRIVE PICK UP PASSENGERS JP PASSENGERS, LEFT TO FOREST HAVEN DRIVE PICK UP ST HAVEN DRIVE PICK UP PASSENGERS, RIGHT TO HANNAFORD IS, LEFT TO LONGCROFT, RIGHT TO PANDORA ROAD TO PHOENIX

		transport Department: Transport Province of KwaZulu-Nata	1	GAZETTE LGKZNG06-2022-MAY REGION: ALL
12.8	FROM PHOENIX WHITEHOUSE PI TO M27 (JABU NO PHOENIX TO VEI FROM PHOENIX PASSENGERS R UP PASSENGERS R STREET TAXI RA RETURN ROUTE	CK UP POINT, PICK UP PASSENGERS GCOBO DRIVE) INTO IRELAND STREE RULAM (ALTERNATIVE ROUTE) TAXI RANK NO 86 PICK UP PASSENGI IGHT TO INDUSTRIAL PARK PICK UP F S, LEFT TO JG CHAMPION DRIVE PICI INK IN VERULAM. STREET TAXI RANK IN VERULAM, INT	HIGHWAY PCIK UP PASSENGER, TO RANK NO103 CONTINUE TO MT EDGECOMBE PICK UP POINT F T VERULAM AND RETURN ON THE SAME ROUTE. ERS LEFT TO PEGASUS STREET PICK UP PASSEN PASSENGERS, RIGHT TO FERNHAM DRIVE PICK U (UP PASSENGERS, LEFT TO RIO2 (GOPALAL HUR O M27 (JABU NGCOBO) RIGHT TO OLD MAIN ROAD	PICK UP PASSENGERS CONTINUE ON R03, LEFT IGERS LEFT TO PHOENIX HIGHWAY PCIK UP IP PASSENGERS, LEFT TO LENHAM DRIVE PICK BANS) RIGHT TO M27, LEFT RO IRELNAD
12.9	KZPRERC2759790 - PHOENIX TO MT EDGECOMBE FROM PHOENIX TAXI RANK NO.86 IN PHOENIX PLAZA PICK UP PASSENGERS LEFT TO PANDORA STREET PICK UP PASSENGERS LEFT TO PARTHENON PICK UP PASSENGERS RIGHT TO PHOENIX HIGHWAY PICK UP PASSENGERS RIGHT TO R02, LEFT TO SIPHOSETHU ROAD, LEFT TO FLANDERS DRIVE TO FLANDERS MALL IN MT. EDGECOMBE AND RETURN TO PHOENIX PLAZA TAXI RANK N086 IN PHOENIX PLAZA ON THE SAME ROUTE.			
12.10	FROM PHOENIX PARTHENON PIC FLANDERS DRIV LEFT TO A B XUI RANK 39 IN DUR FROM BRAMFISI RANK 57 IN DUR FROM JULIUS N' RANK 250 IN DUI	X UP PASSENGERS, RIGHT TOPHOE E, INTO M41, RIGHT INTO BRAMFISHE MA STREET INTO RANK NO79 IN DURI BAN HER ROAD LEFT TO GREY STREET LE BAN YERERE AVENUE RIGHT TO MARKET RBAN HER ROAD INTO DAVID WEBSTER STF	PICK UP PASSENGERS, LEFT TO PANDORA STRE NIX HIGHWAY PICK UP PASSENGERS, RIGHT TO F IR ROAD, LEFT TO SOLDIERS WAY LEFT TO DENN 3AN. FFT TO PRINCE EDWARD STREET TO RANK NO39 ROAD RIGHT TO JOHANNES NKOSI STREET TO R REET RIGHT TO JULIUS NYERERE AVENUE, RIGH	R02, LEFT TO SIPHOSETHU ROAD, LEFT TO IIS HURLEY STREET, LEFT TO INGCUCE STREET IN DURBAN AND RETURN TO PHOENIX. ANK57 IN DURBAN AND RETURN TO PHOENIX.

		transport		GAZETTE
2		Department:		
		Transport		
	ALL SUPE	Province of KwaZulu-Natal		REGION: ALL
1)	Application Nur	nber: APP0139722	2)	Gazette Number: LGKZNG06-2022-MAY
	Applicant: JG M ID NO. 72051007		4)	Applicant Address: C3127 KK FLATS
		ERMONT AND KWADABEKA TAXI OWNERS ASS.		KWADABEKA
5)	Existing Licence	e Holder: NOT APPLICABLE	6)	3610 Existing Licence Holder Address:
	ID NO. NOT APP		-,	NOT APPLICABLE
· ·			8)	Operating Licence Number: LGKZN1503001665
9) 11)	Vehicle Type: M Region: DURBA		10)	1 X 14 (SEATED) + 0 (STANDING)
12.1		0048113 - KWADABEKA KK HOSTEL TO PINETOWN		
				N DINKELMAN ROAD TURN RIGHT INTO SHEPSTONE ROAD TURN
	STREET INTO H	ILL STREET TAXI RANK AND RETURN WITH HILL STREET T	URN LEFT	GLENUGIE ROAD JOIN MOODIE STREET TURN LEFT INTO HILL INTO MOODIE STREET JOIN GLENUGIE ROAD TURN RIGHT INTO
		TURN LEFT INTO CROMPTON STREET TURN LEFT INTO S IRN LEFT INTO NORTH ROAD TURN RIGHT INTO AND INTO		E ROAD TURN RIGHT INTO DUNKELMAN ROAD TURN RIGHT INTO ANK.
12.2	2206PC2206R40	0048114 - KWADABEKA KK TO WESTMEAD		
	FROM KK TAXI F	RANK TURN LEFT INTO NORTH ROAD, TURN RIGHT INTO 12	2TH STRE	ET, JOIN DINKELMAN ROAD TURN RIGHT INTO SHEPSTONE ROAD T INTO GLENUGIE ROAD TURN RIGHT INTO OLD MAIN ROAD,
	RICHMOND ROA	AD TURN RIGHT INTO TRAFFORD STREET JOIN GOODWOO	DD ROAD 1	URN LEFT INTO MAHOGANY ROAD TO A DESIGNATED TAXI STOP METROFILE FROM KK TAXI RANK TURN LEFT INTO NORTH ROAD
	TURN RIGHT IN	TO 12TH STREET JOIN DINKELMAN ROAD TÙRŃ RIGHT INT	O SHEPS	ONE ROAD TURN RIGHT INTO CROMPTON STREET TURN RIGHT AIN ROAD RICHMOND ROAD TURN RIGHT INTO TRAFFORD STREET
	JOIN HILLCLIMB	ROAD TO MONZA ROAD TO A DESIGNATED TAXI STOP AN	ND RETUR	
	SHEPSTONE RC	AD TURN RIGHT INTO CROMPTON STREET TURN RIGHT I	NTO LAUG	INTO AVENUE SOM DINNELIMENT INTO GLENUGJE ROAD, TURN RIGHT INTO
				AXI STOP AND RETURN ALONG THE SAME ROUTE TO KK TAXI
12.3		0048116 - CLERMONT TO PINETOWN		
				ROAD JOIN SHEPSTONE ROAD, TURN RIGHT INTO CROMPTON
	RANK AND RETU	JRN WITH HILL STREET TURN LEFT INTO MOODIE STREET	Г JOIN GLE	OODIE, TURN RIGHT INTO HILL STREET INTO HILL STREET TAXI NUGIE ROAD TURN RIGHT INTO LAUGHT STREET, TURN LEFT INTO
	CROMPTON STE TO CLERMONT		T ROAD C	LERMONT ROAD JOIN CLERMONT ROAD TURN RIGHT INTO NORTH
12.4	2206PB2206R40	0048117 - CLERMONT TO WESTMEAD		
	FROM CLERMO	NT TAXI RANK TURN RIGHT INTO CLERMONT ROAD JOIN F	POSSELT F	ROAD SHEPSTONE ROAD, TURN RIGHT INTO CROMPTON STREET
	TRAFFORD ROA	D JOIN GOODWOOD ROAD, TURN LEFT INTO MAHOGANY	ROAD A T	O A DESIGNATED TAXI STOP AND RETURN ALONG THE SAME RETURN FROM CLERMONT TAXI RANK TURN RIGHT INTO
	CLERMONT ROA	AD JOIN POSSELT RÒÁD JOIN SHEPSTONE ROAD TURN RI	IGHT INTO	CROMPTON STREET TURN RIGHT INTO LAUGHT STREET TURN DAD TURN RIGHT INTO TRAFFORD ROAD JOIN HILLCLIMB ROAD TO
	MONZA ROAD T	O A DESIGNATED TAXI STOP AND RETURN TO CLERMONT	T TAXI RAN	
	TURN RIGHT IN	TO CROMPTON STREET TURN RIGHT INTO LAUGHT STREE	ET TURN L	EFT INTO GLENUGIE ROAD TURN RIGHT INTO OLD MAIN ROAD DLM ROAD TURN RIGHT INTO CIRCUIT ROAD TURN RIGHT INTO
	CLARK ROAD TU	JRN LEFT INTO ALEXANDER ROAD TO A DESIGNATED TAX		ID RETURN ALONG THE SAME ROUTE TO CLERMONT TAXI RANK.
12.5		0048118 - CLERMONT TO DURBAN		
	ROAD, TURN RI	GHT INTO M13 JOIN N3, WESTERN FREE WAY, TURN RIGH	T INTO GR	ROAD, TURN LEFT INTO OTTO VOLEK ROAD JOIN STAPLETON EY STREET, TURN LEFT INTO WEST STREET, TURN LEFT INTO
	UNIVERSITY AV	ENUE TURN RIGHT INTO RANK NO231 WARWICK AVENUE	AND RETU	ET, TURN LEFT INTO LEOPOLD STREET, JOIN MARKET STREET, JRN WITH WARWICK AVENUE, TURN LEFT INTO CANNONGATE
12.6		OFF RAMP AND USE SAME ROUTE TO CLERMONT TAXI R 0048107 - KWADABEKA TO PINETOWN	ANK.	
12.0				DAD, TURN LEFT INTORD AVENUE, JOINING DINKELMAN ROAD,
	TURN RIGHT IN	TO SHEPSTONE ROAD, TURN RIGHT INTO CROMPTON STR	REET, TUR	N RIGHT INTO UNION LANE, TURN LEFT INTO GLENUGIE ROAD ANK AND RETURN WITH HILL STREET, TURN LEFT INTO MOODIE
	STREET JOIN ST	TREET JOIN GLENUGIE ROAD TURN RIGHT INTO LAUTH ST	TREET, TU	RN LEFT INTO CROMPTON STREET, TURN LEFT INTO SHEPSTONE
12.7		GHT INTO DINKELMAN ROAD TURN LEFT INTO NORTH ROA 0048108 - KWADABEKA TO DURBAN	AD, AND PI	COLEED TO KWA-DABEKA A TAXI RAINK.
	FROM KWADAB	EKA A TAXI RANK. PASSING KK HOSTEL TURN LEFT INTO	NORTH RO	DAD, TURN RIGHT INTORD AVENUE JOIN DINKELMAN ROAD,
				HT INTO WESTERN FREEWAY, TURN RIGHT INTO GREY STREET D PINE STREET, TURN RIGHT INTO RUSSEL STREET, TURN LEFT
	INTO LEOPOLD	STREET, TO CITY MARKET, UNIVERSITY AVENUE TURN RI	IGHT INTO	RANK NO231 WARWICK AVENUE AND RETURN WITH WARWICK IE SAME ROUTE IN THE OPPOSITE DIRECTION AND PROCEED TO
	KWA-DABEKA "A	N" TAXI RANK.		
12.8				
	ROAD, TURN RI	GHT INTO SHEPSTONE ROAD, TURN RIGHT CROMPTON S	TREET, TL) NORTH ROAD, TURN RIGHT INTO3RD AVENUE JOIN DINKELMAN RN RIGHT INTO UNION LANE, TURN LEFT INTO GLENUGIE ROAD
	GLENUGIE ROA	D, TURN RIGHT INTO LAUTH STREET, TURN LEFT INTO CR	ROMPTON	RETURN WITH HILL STREET, TURN LEFT INTO MOODIE STREET JOIN STREET, TURN LEFT INTO SHEPTONE ROAD, TURN RIGHT INTO
		AD, TURN LEFT INTO 1ST AVENUE LEFT INTO NORTH ROA		

		transport	GAZETTE
235		Department:	
1		Transport	LGKZNG06-2022-MAY
	States and States	Province of KwaZulu-Nata	REGION: ALL
12.9	2206PC21004R0	0048111- KWADABEKA D TO DURBAN	
	ROAD, JOIN OTT INTO WEST STR STREET TURN F	FO VOLEK ROAD JOIN STAPLETON RO REET TURN LEFT INTO ALIWAL STREET RIGHT INTO CITY MARKET UNIVERSITY REFT INTO CANNONGATE ROAD ALON	EKA CLINIC TURN RIGHT INTO NORTH ROAD TURN RIGHT INTO&RD AVENUE JOIN DINKELMAN AD, TURN LEFT TO M13 JOIN WESTERN FREE WAY, TURN RIGHT INTO GREY STREET TURN LEFT TURN LEFT INTO PINE STREET, TURN RIGHT INTO RUSSEL STREET TURN LEFT INTO LEOPOLD AVENUE TURN RIGHT INTO RANK NO231 WARWICK AVENUE AND RETURN WITH WARWICK G N& OFF RAMP AND USING THE SAME ROUTE IN THE OPPOSITE DIRECTION AND PROCEED TO
12.10	2206PC21004R0	0048112 - KWADABEKA KK HOSTEL TO	DURBAN
	ROAD TURN RIG LEFT INTO ALIW UNIVERSITY AV CANNONGATE F	GHT INTO M13 JOIN N3 TURN RIGHT IN AY STREET TURN LEFT INTO PINE ST ENUE TURN RIGHT INTO RANK NO231 ROAD ALONG N3 OFF RAMP AND USING	TURN RIGHT INTO 12TH STREET JOIN DINKELMAN ROAD OTTO VOLEK ROAD JOIN STAPLETON TO WESTERN FREEWAY, TURN RIGHT INTO GREY STREET TURN LEFT INTO WEST STREET TURN REET, TURN RIGHT INTO RUSSEL STREET, TURN LEFT INTO LEOPOLD STREET, TO CITY MARKET WARWICK AVENUE AND RETURN AND RETURN WITH WARWICK AVENUE TURNING LEFT INTO 3 THE SAME ROUTE PROCEEDING TO KK HOSTEL TAXI RANK.
12.11	2206PB21004R0	0048115 - CLERMONT TO DURBAN	
	M13 JOIN N3, WI INTO PINE STRE RANK NO. 231 W ROUTE TO CLEF	ESTERN FREE WAY TURN RIGHT INTO EET, TURN RIGHT INTO RUSSEL STREE IARWICK AVENUE AND RETURN WITH RMONT TAXI RANK.	RMONT ROAD TURN LEFT INTO OTTO VOLEK ROAD JOIN STAPLETON ROAD, TURN RIGHT INTO GREY STREET TURN LEFT INTO WEST STREET TURN LEFT INTO ALIWAL STREET TURN LEFT ET, TURN LEFT INTO LEOPOLD, JOIN MARKET STREET, UNIVERSITY AVENUE TURN RIGHT INTO WARWICK AVENUE TURN LEFT INTO CANNONGATE ROAD INTO 13 OFF RAMP AND USE SAME
12.12	GENERAL CONE 1).PASSENGERS 2) ON THE INBO AVENUE TAXI R	UND TRIP TO DURBAN, NO PASSENGE ANK NO231	WN ONLY AT DESIGNATED TAXI RANKS OR TAXI STOPS, WHICH SHALL EXCLUDE BUS STOPS. RS MAY BE PICKED UPEN ROUTE FROM ENTERING THE N8, UNTIL REACHING UNIVERSITY GERS MAY BE SET DOWN UNTIL REACHING M3.
	4) ENTRY OR RA		T PERMITTED WITHOUT THE WRITTEN PERMISSION OF THE LANDLORD, A COPY OF WHICH
	5) WITHOUT HAY 2000, THE PICKI 6) AT RANKS, W RANK, EXCESS 7)RANK PERMIT AND CITIES AND 8) THE ALLOCAT FAITH AND THAY DUE TO IT HAVII SUCH INSTANCE	VING ENTERED INTO AN AGREEMENT NG UP OR SETTING OF PASSENGERS HETHER ON-STREET OR OFF-STREET VEHICLES MUST HOLD ELSEWHERE. S OR LETTERS OF AUTHORITY MUST I N PARTICULAR INTER-PROVINCIAL I FION OF ANY ROUTE OR PORTION OF T SUCH ROUTE WILL BE INVALID SHOU NG BEEN APPROVED BASED ON INCO E THE OPERATING LICENCE MUST BE	WITH OTHER OPERATORS ON A COMMON ROUTE, AS CONTEMPLATED BY SECTION88(2) OF ACT ON SUCH AGREEMENT MUST BE SUPPLIED TO THE BOARD. , ONLY THE TAXIS THAT CAN BE ACCOMADATED IN THE DEMARCATED AREA MAY OCCUPY THE BE PRODUCED IN RESPECT OF ALL RANKS IN MUNICIPAL AREAS, IN PARTICULAR MAJOR TOWNS DESTINATIONS. ROUTE IS SUBJECT TO THE CONDITION THAT IT HAS BEEN APPROVED AND ALLOCATED IN GOOT JLD IT TRANSPIRE THAT THE ROUTE OR PORTION THERE OF WILL, OR HAS CAUSED CONFLICT RRECT OR FALSE INFORMATION SUPPLIED TO THE BOARD OR AS RESULT OF AN ERROR.IN RETURNED TO THE BOARD FOR CORRECTION. ZLE INSURANCE AS WELL AS PERSONAL LIABILITY INSURANCE.
12.13	,	0050241 - KWADABEKA D TO DURBAN	
	ROAD, JOIN OTT LEFT INTO WES LEOPOLD STRE WARWICK AVEN	FO VOLEK ROAD, JOIN STAPLETON RC T STREET, TURN LEFT INTO ALIWAL S ET, TURN RIGHT INTO CITY MARKET, I	EKA CLINIC TURN RIGHT INTO NORTH ROAD, TURN RIGHT INTO&RD AVENUE, JOIN DINKLEMAN NAD, TURN LEFT TO MI3, JOIN N3, WESTERN FREE WAY, TURN RIGHT INTO GREY STREET, TURN TREET, TURN LEFT INTO PINE STREET, TURN RIGHT INTO RUSSEL STREET, TURN LEFT INTO JNIVERSITY AVENUE, TURN RIGHT INTO RANK NO231 WARWICK AVENUE AND RETURN WITH ROAD ALONG NO OFF RAMP AND USING THE SAME ROUTE IN THE OPPOSITE DIRECTION AND
12.14	2206PC2206LS0	0050243 - KK HOSTEL TO DURBAN	
	STAPLETON RO STREET, TURN I CITY MARKET, U	AD, TURN RIGHT INTO M13 JOIN N3, TI LEFT INTO AILWAL STREET, TURN LEF JNIVERSITY AVENUE, TURN RIGHT INT	TURN RIGHT INTO 12TH STREET JOIN DINKELMAN ROAD JOIN OTTO VOLEK ROAD, JOIN JRN RIGHT INTO WESTERN FREEWAY, TURN RIGHT INTO GREY STREET, TURN LEFT INTO WEST T INTO PINE STREET, TURN RIGHT INTO RUSSEL STREET, TURN LEFT INTO LEOPOLD STREET, T O RANK NO.231/ WARWICK AVENUE AND RETURN WITH WARWICK AVENUE TURNING LEFT INTO 3 THE SAME ROUTE PROCEEDING TO KK HOSTEL TAXI RANK.
12.15	2206PC2206RK0	0050246 - KK HOSTEL TO PINETOWN	
	TURN RIGHT IN HILL STREET IN INTO LAUTH ST	TO CROMPTON STREET, TURN RIGHT TO HILL STREET TAXI RANK AND RETU REET, TURN LEFT INTO CROMPTON S	I RIGHT INTO 12TH STREET, JOIN DINKELMAN ROAD, TURN RIGHT INTO SHEPSTONE ROAD, INTO UNION LANE, TURN LEFT INTO GLENUGIE ROAD, JOIN MOODIE STREET, TURN LEFT INTO JRN WITH HILL STREET, TURN LEFT INTO MOODIE STREET, JOIN GLENUGIE ROAD, TURN RIGHT TREET, TURN LEFT INTO SHEPSTONE ROAD, TURN RIGHT INTO DINKELMAN ROAD, TURN RIGHT JRN RIGHT INTO AND INTO KK TAXI RANK.
12.16	2206LS2206RK0	0050252 - DURBAN TO PINETOWN	
			F-RAMP, JOIN N8, TO JOIN M13 TO JOIN UNDERWOOD ROAD TURN INTO CAVERSHAME TURN IREET AND INTO HILL STREET TAXI RANK AND RETURN ALONG THE SAME ROUTE IN REVERSE
12.17	2206PC21004R0	0048109 - KWADABEKA A TO DURBAN	
	JOINING OTTO V TURN LEFT INTO	/OLEK ROAD, JOIN STAPLETON ROAD D WEST STREET, TURN LEFT INTO ALI STREET, TO CITY MARKET, UNIVERSI LEFT INTO CANNONGATE ROAD ALON	L TURN LEFT INTO NORTH ROAD, TURN RIGHT INTORD AVENUE JOIN DINKELMAN ROAD, , JOIN M13, JOIN N3 TURN RIGHT INTO WESTERN FREEWAY, TURN RIGHT INTO GREY STREET WAL STREET, TURN LEFT INTO PINE STREET, TURN RIGHT INTO RUSSEL STREET, TURN LEFT TY AVENUE TURN RIGHT INTO RANK NO231 WARWICK AVENUE AND RETURN WITH WARWICK G NO OFF RAMP AND USING THE SAME ROUTE IN THE OPPOSITE DIRECTION AND PROCEED TO
12.18	21004R2206RK0	0048119 - CLERMONT TO PINETOWN	
			RMONT ROAD JOIN POSSELT ROAD JOIN SHEPSTONE ROAD, TURN RIGHT INTO CROMPTON INTO GLENUGIE ROAD JOIN MOODIE STREET, TURN RIGHT INTO HILL STREET INTO HILL STREET
	RETURN		
			I JOIN GLENUGIE ROAD, TURN RIGHT INTO LAUTH STREET, TURN LEFT INTO CROMPTON DSSELT ROAD JOIN CLERMONT ROAD TURN RIGHT INTO NORTH ROAD TO CLERMONT TAXI

		transport		GAZETTE .gkzng06-2022-may
R		Transport Province of KwaZulu-Natal	F	REGION: ALL
12.19	21004R2206P900	048120 - CLERMONT TO WESTMEAD		
	TURN RIGHT INT TRAFFORD ROA	NT TAXI RANK TURN INTO CLERMONT ROAD JOIN O LAUGHT STREET, TURN LEFT INTO GLENUGIE I D JOIN GOODWOOD ROAD, TURN LEFT INTO MAH MONT TAXI RANK.	OAD, TURN LEFT INTO OLD MAIN ROAD	, JOIN RICHMOND ROAD, TURN RIGHT INTO
	STREET, TURN F	NT TAXI RANK TURN RIGHT INTO CLERMONT ROAI RIGHT INTO LAUTH STREET, TURN LEFT INTO GLE IFFORD ROAD JOIN HILLCLIMB ROAD TO MONZA 1	NUGIE ROAD, TURN RIGHT INTO OLD MA	IN ROAD JOIN RICHMOND ROAD, TURN
	TURN RIGHT INT ALEXANDER RO	NT TAXI RANK TURN RIGHT INTO CLERMONT ROAI O LAUTH STREET, TURN LEFT INTO GLENUGIE R AD, TURN LEFT TO MALCOLM ROAD, TURN RIGHT IGNATED TAXI STOP AND RETURN ALONG THE SA	AD TURN RIGHT INTO OLD MAIN ROAD . INTO CIRCUIT ROAD, TURN RIGHT INTO	JOIN RICHMOND ROAD, TURN RIGHT INTO
12.20	2206PC2206RK0	0050236 - KWADABEKA A TO PINETOWN		
	TURN RIGHT INT JOINING MOODI STREET JOIN GI	EKA A TAXI RANK, PASSING KK HOSTEL TURN LEF O SHEPSTONE ROAD, TURN RIGHT INTO CROMP E STREET, TURN LEFT INTO HILL STREET, INTO H ENUGIE ROAD TURN RIGHT INTO LAUTH STREET KELMAN ROAD TURN LEFT INTO NORTH ROAD, AI	ON STREET, TURN RIGHT INTO UNION L LL STREET TAXI RANK AND RETURN WIT TURN LEFT INTO CROMPTON STREET,	ANE, TURN LEFT INTO GLENUGIE ROAD TH HILL STREET, TURN LEFT INTO MOODIE TURN LEFT INTO SHEPSTONE ROAD TURN
12.21	2206PC2206RK0	0050238 - KWADABEKA D TO PINETOWN		
	ROAD, TURN RIC ROAD JOIN MOC STREET JOIN GI	EKA, D TAXI RANK, PASSING KWA- DABEKA CLINIG SHT INTO SHEPSTONE ROAD, TURN RIGHT INTO G IDIE STREET, TURN RIGHT INTO HILL STREET, INT ENUGIE ROAD, TURN RIGHT INTO LAUTH STREET KELMAN ROAD, TURN LEFT INTO 1ST AVENUE, LE	ROMPTON STREET, TURN RIGHT INTO L O HILL TAXI RANK AND RETURN WITH HI , TURN LEFT INTO CROMPTON STREET,	JNION LANE, TURN LEFT INTO GLENUGIE ILL STREET, TURN LEFT INTO MOODIE TURN LEFT INTO SHEPSTONE ROAD, TURN
12.22	2206PC2206RK0	0050247 - KK HOSTEL TO WESTMEAD		
	TURN LEFT INTO RICHMOND ROA	VANK TURN LEFT INTO NORTH ROAD, TURN RIGHT O CROMPTON STREET, TURN RIGHT INTO LAUTH D, TURN RIGHT INTO TRAFFORD STREET, JOIN G ONG THE SAME ROUTE TO KK TAXI RANK.	TREET, TURN LEFT INTO GLENUGIE ROA	AD, TURN RIGHT INTO OLD MAIN ROAD,
	ROAD, TURN RIG ROAD, TURN RIG	XANK TURN LEFT INTO NORTH ROAD, TURN RIGHT GHT INTO SHEPSTONE ROAD, TURN RIGHT INTO C GHT INTO OLD MAIN ROAD, RICHMOND ROAD, TUF XI STOP, AND RETURN ALONG THE SAME ROUTE	ROMPTON STREET, TURN RIGHT INTO L N RIGHT INTO TRAFFORD STREET JOIN	
	ROAD, TURN RIG ROAD, TURN RIG	XANK TURN LEFT INTO NORTH ROAD, TURN RIGHT SHT INTO SHEPSTONE ROAD, TURN RIGHT INTO C SHT INTO OLD MAIN ROAD, RICHMOND ROAD, TUF OAD, TURN RIGHT INTO CLARK ROAD, TURN LEFT D KK TAXI RANK.	ROMPTON STREET, TURN RIGHT INTO L N RIGHT INTO ALEXANDER ROAD, TURN	LEFT INTO MALCOM ROAD, TURN RIGHT

K		transport		C A ZETTE
Ż		transport Department:		GAZETTE LGKZNG06-2022-MAY
2		Transport		REGION: ALL
	AND AND AND A	Province of KwaZulu-Natal		REGION: ALL
1)		nber: APP0139723	2)	Gazette Number: LGKZNG06-2022-MAY
3)	Applicant: JG N ID NO. 7205100		4)	Applicant Address: C3127 KK FLATS
	Association: CL	ERMONT AND KWADABEKA TAXI OWNERS ASS.		KWADABEKA 3610
5)	Existing Licenc ID NO. NOT APP	e Holder: NOT APPLICABLE PLICABLE	6)	Existing Licence Holder Address: NOT APPLICABLE
7)	Type of applica	tion: NEW OPERATING LICENCE	8)	Operating Licence Number: LGKZN1503001666
9)	Vehicle Type: M		10)	1 X 9-16 (SEATED) + 0 (STANDING)
11)	Region: DURBA			
12.1		0048118 - CLERMONT TO DURBAN		
	ROAD, TURN RI ALIWAL STREE UNIVERSITY AV	GHT INTO M13 JOIN N3, WESTERN FREE WAY, TURN RIGH T, TURN LEFT INTO PINE STREET, TURN RIGHT INTO RUS	IT INTO GE SELL STRE AND RET	ROAD, TURN LEFT INTO OTTO VOLEK ROAD JOIN STAPLETON REY STREET, TURN LEFT INTO WEST STREET, TURN LEFT INTO EET, TURN LEFT INTO LEOPOLD STREET, JOIN MARKET STREET, URN WITH WARWICK AVENUE, TURN LEFT INTO CANNONGATE
12.2	GENERAL CONI 1).PASSENGER	OUND TRIP TO DURBAN, NO PASSENGERS MAY BE PICKEI	NATED TA D UPEN RC	XI RANKS OR TAXI STOPS, WHICH SHALL EXCLUDE BUS STOPS. JUTE FROM ENTERING THE 18, UNTIL REACHING UNIVERSITY
	3) ON THE TRIP 4) ENTRY OR R/	TO MOLWENI WYEBANK, NO PASSENGERS MAY BE SET		TIL REACHING M3. WRITTEN PERMISSION OF THE LANDLORD, A COPY OF WHICH
	2000, THE PICK 6) AT RANKS, W	ING UP OR SETTING OF PASSENGERS ON SUCH AGREEN	IENT MUST	N A COMMON ROUTE, AS CONTEMPLATED BY SECTION88(2) OF ACT F BE SUPPLIED TO THE BOARD. BE ACCOMADATED IN THE DEMARCATED AREA MAY OCCUPY THE
	7)RANK PERMIT AND CITIES AND	S OR LETTERS OF AUTHORITY MUST BE PRODUCED IN F D IN PARTICULAR INTER-PROVINCIAL DESTINATIONS.		OF ALL RANKS IN MUNICIPAL AREAS, IN PARTICULAR MAJOR TOWNS
	FAITH AND THA DUE TO IT HAVI SUCH INSTANC	T SUCH ROUTE WILL BE INVALID SHOULD IT TRANSPIRE	THAT THE NFORMAT E BOARD F	
12.3	2206PC2206LS0	0050241 - KWADABEKA D TO DURBAN		
	ROAD, JOIN OT LEFT INTO WES LEOPOLD STRE WARWICK AVEN	TO VOLEK ROAD, JOIN STAPLETON ROAD, TURN LEFT TO ST STREET, TURN LEFT INTO ALIWAL STREET, TURN LEFT ET, TURN RIGHT INTO CITY MARKET, UNIVERSITY AVENU	M13, JOIN INTO PINE JE, TURN F	NORTH ROAD, TURN RIGHT INTORD AVENUE, JOIN DINKLEMAN N3, WESTERN FREE WAY, TURN RIGHT INTO GREY STREET, TURN STREET, TURN RIGHT INTO RUSSEL STREET, TURN LEFT INTO RIGHT INTO RANK NO231 WARWICK AVENUE AND RETURN WITH ID USING THE SAME ROUTE IN THE OPPOSITE DIRECTION AND
12.4		0050243 - KK HOSTEL TO DURBAN		
	STAPLETON RC STREET, TURN CITY MARKET, U)AD, TURN RIGHT INTO M13 JOIN N3, TURN RIGHT INTO W LEFT INTO AILWAL STREET, TURN LEFT INTO PINE STREI	ESTERN F ET, TURN F ARWICK A'	ET JOIN DINKELMAN ROAD JOIN OTTO VOLEK ROAD, JOIN REEWAY, TURN RIGHT INTO GREY STREET, TURN LEFT INTO WEST RIGHT INTO RUSSEL STREET, TURN LEFT INTO LEOPOLD STREET, T VENUE AND RETURN WITH WARWICK AVENUE TURNING LEFT INTO DING TO KK HOSTEL TAXI RANK.
12.5	2206PC2206RK0	00050246 - KK HOSTEL TO PINETOWN		
	TURN RIGHT IN HILL STREET IN INTO LAUTH ST	TO CROMPTON STREET, TURN RIGHT INTO UNION LANE, ITO HILL STREET TAXI RANK AND RETURN WITH HILL STR	TURN LEF EET, TURI INTO SHE	OIN DINKELMAN ROAD, TURN RIGHT INTO SHEPSTONE ROAD, T INTO GLENUGIE ROAD, JOIN MOODIE STREET, TURN LEFT INTO N LEFT INTO MOODIE STREET, JOIN GLENUGIE ROAD, TURN RIGHT PSTONE ROAD, TURN RIGHT INTO DINKELMAN ROAD, TURN RIGHT (TAXI RANK.
12.6	2206PC21004R0	0048109 - KWADABEKA A TO DURBAN		
	JOINING OTTO TURN LEFT INTO INTO LEOPOLD	VOLEK ROAD, JOIN STAPLETON ROAD, JOIN M13, JOIN N3 O WEST STREET, TURN LEFT INTO ALIWAL STREET, TURR STREET, TO CITY MARKET, UNIVERSITY AVENUE TURN F LEFT INTO CANNONGATE ROAD ALONG N8 OFF RAMP AN	TURN RIG N LEFT INT	OAD, TURN RIGHT INTOIRD AVENUE JOIN DINKELMAN ROAD, SHT INTO WESTERN FREEWAY, TURN RIGHT INTO GREY STREET O PINE STREET, TURN RIGHT INTO RUSSEL STREET, TURN LEFT) RANK NO231 WARWICK AVENUE AND RETURN WITH WARWICK HE SAME ROUTE IN THE OPPOSITE DIRECTION AND PROCEED TO
12.7	21004R2206RK0	00048119 - CLERMONT TO PINETOWN		
				ROAD JOIN SHEPSTONE ROAD, TURN RIGHT INTO CROMPTON IOODIE STREET, TURN RIGHT INTO HILL STREET INTO HILL STREET
	RETURN			
				N RIGHT INTO LAUTH STREET, TURN LEFT INTO CROMPTON NT ROAD TURN RIGHT INTO NORTH ROAD TO CLERMONT TAXI

		transport Department: Transport Province of KwaZulu-Nat	- tal	GAZETTE LGKZNG06-2022-MAY REGION: ALL
12.8	21004R2206P900	0048120 - CLERMONT TO WESTMEA	D	
	TURN RIGHT INT TRAFFORD ROA	O LAUGHT STREET, TURN LEFT IN	TO GLENUGIE ROAD, TURN LEFT INTO OLD MA	NE ROAD, TURN RIGHT INTO CROMPTON STREET, IN ROAD, JOIN RICHMOND ROAD, TURN RIGHT INTO 'ED TAXI STOP AND RETURN ALONG THE SAME
	STREET, TURN F	RIGHT INTO LAUTH STREET, TURN L	LEFT INTO GLENUGIE ROAD, TURN RIGHT INTO	EPSTONE ROAD, TURN RIGHT INTO CROMPTON O OLD MAIN ROAD JOIN RICHMOND ROAD, TURN ID RETURN TO CLERMONT TAXI RANK ALONG THE
	TURN RIGHT INT ALEXANDER RO	O LAUTH STREET, TURN LEFT INTO AD, TURN LEFT TO MALCOLM ROAD	GLENUGIE ROAD TURN RIGHT INTO OLD MAIL	ONE ROAD, TURN RIGHT INTO CROMPTON STREET, N ROAD JOIN RICHMOND ROAD, TURN RIGHT INTO HT INTO CLARK ROAD, TURN LEFT INTO ALEXANDE RANK.
12.9	2206PC2206RK0	0050236 - KWADABEKA A TO PINETO	ИМС	
	TURN RIGHT INT JOINING MOODII STREET JOIN GL	O SHEPSTONE ROAD, TURN RIGHT E STREET, TURN LEFT INTO HILL ST ENUGIE ROAD TURN RIGHT INTO L	INTO CROMPTON STREET, TURN RIGHT INTO TREET, INTO HILL STREET TAXI RANK AND RET	T INTORD AVENUE JOINING DINKELMAN ROAD, UNION LANE, TURN LEFT INTO GLENUGIE ROAD URN WITH HILL STREET, TURN LEFT INTO MOODIE TREET, TURN LEFT INTO SHEPSTONE ROAD TURN A TAXI RANK.
12.10	2206PC2206RK0	0050238 - KWADABEKA D TO PINET	OWN	
	ROAD, TURN RIC ROAD JOIN MOC STREET JOIN GL	GHT INTO SHEPSTONE ROAD, TURN DIE STREET, TURN RIGHT INTO HIL LENUGIE ROAD, TURN RIGHT INTO I	N RIGHT INTO CROMPTON STREET, TURN RIGH LL STREET, INTO HILL TAXI RANK AND RETURN	ND, TURN RIGHT INTOWRD AVENUE JOIN DINKELMAN IT INTO UNION LANE, TURN LEFT INTO GLENUGIE I WITH HILL STREET, TURN LEFT INTO MOODIE STREET, TURN LEFT INTO SHEPSTONE ROAD, TURN ICEED TO KWA DABEKA"D" TAXI RANK.
12.11	2206PC2206RK0	0050247 - KK HOSTEL TO WESTMEA	ND	
	TURN LEFT INTO RICHMOND ROA	CROMPTON STREET, TURN RIGHT	I INTO LAUTH STREET, TURN LEFT INTO GLENI TREET, JOIN GOODWOOD ROAD, TURN LEFT IN	ELMAN ROAD, TURN RIGHT INTO SHEPSTONE ROAD JGIE ROAD, TURN RIGHT INTO OLD MAIN ROAD, ITO MAHOGANY ROAD TO A DESIGNATED TAXI STO
	ROAD, TURN RIC ROAD, TURN RIC	GHT INTO SHEPSTONE ROAD, TURN	OND ROAD, TURN RIGHT INTO TRAFFORD STRE	LMAN IT INTO LAUGHT STREET, TURN LEFT INTO GLENUG EET JOIN HILLCLIMB ROAD, TO MONZA ROAD TO A
	ROAD, TURN RIC ROAD, TURN RIC	GHT INTO SHEPSTONE ROAD, TURN GHT INTO OLD MAIN ROAD, RICHMO OAD, TURN RIGHT INTO CLARK ROA	OND ROAD, TURN RIGHT INTO ALEXANDER ROA	.MAN IT INTO LAUGHT ROAD, TURN LEFT INTO GLENUGIE AD, TURN LEFT INTO MALCOM ROAD, TURN RIGHT DESIGNATED TAXI STOP, AND RETURN ALONG THE

		transport Department: Transport Province of KwaZulu-Natal		GAZETTE LGKZNG06-2022-MAY REGION: ALL
1)	Application Num	iber: APP0139768	2)	Gazette Number: LGKZNG06-2022-MAY
3)	Applicant: JE NT ID NO. 57060503 Association: VR		4)	Applicant Address: P.O BOX653 VRYHEID 3100
5)	Existing Licence ID NO. 55071655	e Holder: MA NTOMBELA 80084	6)	Existing Licence Holder Address: P O BOX 653 VRYHEID KWAZULU NATAL
				3100
7)	Type of applicat	ion: DECEASED TRANSFER	8)	Operating Licence Number: LGKZN0803000535
9)	Vehicle Type: MI	NIBUS	10)	1 X 13 (SEATED) + 0 (STANDING)
11)	Region: ZULULA	ND		
12.1	FROM VRYHEID LEFT INTO R69, (RANK AND RETL	CONTINUE AND TURN RIGHT INTO P274, CONTINUI	/ VRYHEID PLAZA E AND PASS MNY	A TAXI RANK IN VRYHEID INTO STRETCH CRESCENT ROAD, TURN ATHI POST OFFICE AND CONTINUE TO MSAHWENI STORE TAXI
12.2	FROM VRYHEID	PLAZA TAXI RANK INTO STRETCH CRESCENT ROA	.D, TURN LEFT IN	TO R66, CONTINUE WITH THE SAME ROAD, TURN RIGHT INTO R618, INTO NONGOMA TAXI RANK AND RETURN USING THE SAME
12.3	FROM VRYHEID R69 THEN TURN	0047698 - VRYHEID PLAZA TO PONGOLA PLAZA TAXI RANK INTO STRETCH CRESCENT, TUR LEFT INTO N2 AND PROCEED UNTIL REACHING PC EY: SAME AS FORWARD.		, CONTINUE ALONG R69, PASS LOUWSBURG, CONTINUE ALONG NK, AND RETURN.
12.4		047988 - VRYHEID PLAZA TO HLOBANE.		
	FROM VRYHEID TAXI RANK.	PLAZA TAXI RANK INTO STRETCH CRESCENT ROA	D, TURN LEFT IN	TO P69 AND TURN RIGHT INTO P49 AND PROCEED TO HLOBANE
12.5	KZN601NS10160	- VRYHEID TO ERMELO		
	PROCEED WITH TURN LEFT TO E	R33 AND TURN LEFT INTO N2, CONTINUE WITH N2 I	NTO PIET RETIEF	TURN LEFT INTO P34/4 CONTINUE WITH PAULPIETERSBURGH F, CONTINUE WITH № INTO ERMELO, VOORTREKKER (№) AND D TURN RIGHT, THEN TURN LEFT WITH SLUITER STREET, THEN INT

		transport		GAZETTE	
2		Department:		LGKZNG06-2022-MAY	
4		Transport Province of KwaZulu-Natal		REGION: ALL	
1)	Application Nur	mber: APP0139770	2)	Gazette Number: LGKZNG06-2022-MAY	
3)	Applicant: JE N ID NO. 5706050 Association: VF		4)	Applicant Address: P.O BOX 653 VRYHEID 3100	
5)	Existing Licenc ID NO. 5507165	e Holder: MA NTOMBELA 580084	6)	Existing Licence Holder Address: P O BOX 653 VRYHEID KWAZULU NATAL	
				3100	
7)		tion: RENEWAL AND DECEASED TRANSFER	8)	Operating Licence Number: LGKZN0803000906	
9) 11)	Vehicle Type: M Region: ZULUL		10)	1 X 13 (SEATED) + 0 (STANDING)	
11))047989 - BHEKUZULU TO VRYHEID			
	FROM BHEKUZULU TAXI RANK TO VRYHEID PLAZAFROM BHEKUZULU TAXI RANK INTO R69, TURN RIGHT INTO STRETCH CRESCENT, CONTINUE WITH THE SAME ROAD AND JOIN CHURCH STREET, CONTINUE WITH SAME ROAD AND TURN LEFT INTO WEST STREET, CONTINUE WITH THE SAME ROAD AND TURN LEFT INTO SOUTH STREET, CONTINUE WITH THE SAME ROAD AND TURN RIGHT INTO STRETCH CRESCENT AND TURN LEFT INTO BHEKUZULU TAXI RANK.				
12.2	2100M11000FT10047692 - VRYHEID TO WANDERERS & WOLMARANS (WANDERERS & WOLMARANS)				
	FROM RAILWAY STATION, TURN RIGHT INTO STRETCH CRESCENT, TO CHURCH STREET, INTO 84 AND TURN RIGHT INTO M11 INTO LAINGSNEK STREET, LEFT INTO JOUBERT STREET, THEN RIGHT AGAIN INTO PIENAAR STREET, IN VOLKRUST, THEN CONTINUE WITH 83 PAST STANDERTON, PASSING GREYLINGSTAD THEN RIGHT TO 61 PASSING BALFOUR TO JOIN N3 PASSING HEIDELBERG TURN LEFT TO M2 WEST, TURN INTO RISSIK STREET, INTO DE VILLIERS, INTO WANDERERS STREET, TAKIN RANK IN JOHANNESBURG, AND RETURN USING THE SAME ROUTE				
12.3	2207J52202DH1	0121011 - VRYHEID TO LADYSMITH			
	PASS GLENCOE) PLAZA TAXI RANK INTO CHURCH STREET AND JOIN R84 WI E, CONTINUE WITH THE SAME ROAD AND JOIN N11 AND CON ISING THE SAME ROUTE	ITH BECO NTINUE V	DME R33 CONTINUE WITH SAME ROAD PASS DUNDEE JOIN R602 VITH THE SAME ROAD UNTIL REACHING LADYSMITH TAXI RANK,	
12.4	2207J51205GJ10	0176473 - VRYHEID TO JOHANNESBURG			
	FROM VRYHEID PLAZA TAXI RANK INTO STREET CRESCENT ROAD TURN LEFT IN 169 TURN LEFT INTO P34/4 CONTINUE WITH PAULPIETERSBURG PROCEED WITH R33 AND TURN LEFT INTO N2 CONTINUE WITH N2 INTO PIET RETIEF CONTINUE WITH N2 INTO ERMELO, CONTINUE WITH N2 PASS BETHAL AND JOIN N17, CONTINUE AND PASS LEANDRA, PROCEED WITH N17, PASS SPRINGS PASS TOLL GATE AND JOIN 19 PROCEED WITH N3 JOIN M2 WEST TURN INTO RISSIK STREET, INTO DE VILLIERS INTO WANDERERS STREET TAXI RANK IN JOHANNESBURG RETURN JOURNEY SAME AS FORWARD JOURNEY.				
12.5	2100M121005B1	0047696 - VRYHEID PLAZA TAXI RANK TO EMPANGENI			
	ROAD, PASS ME) PLAZA TAXI RANK IN VRYHEID INTO STRETCH CRESCENT, ELMOTH TURN LEFT TO NKWALINI, CONTINUE THE SAME R(NEY: SAME AS FORWARD JOURNEY.	, TURN LI OAD AND	EFT INTO EAST STREET INTO R 4 AND CONTINUE WITH THE SAME) TURN RIGHT INTO EMPANGENI TAXI RANK AND RETURN.	
12.6	2207J52207GY1	0121010 - VRYHEID TO NQUTHU.			
	FROM VRYHEID P54,CONTINUE) TAXI RANK INTO CHURCH STREET AND JOIN R34,CONTINU WITH THE SAME ROAD AND TURN LEFT INTO NQUTHU TAXI	ie with t I rank.	THE SAME ROAD AND TURN LEFT AT BLOOD RIVER INTO	
	RETURN JOURN	NEY: SAME AS FORWARD JOURNEY.			
	FROM VRYHEID PLAZA TAXI RANK INTO CHURCH STREET THEN TURN LEFT INTO EAST STREET AND JOIN 184 CONTINUE WITH THE SAME ROAD AND TURN RIGHT INTO P463 CONTINUE WITH THE SAME ROAD INTO EMONDLO AND CONTINUE PASS MONDLO AND TURN LEFT INTO 164 CONTINUE WITH THE SAME ROAD AND TURN LEFT INTO NQUTHU TAXI RANK.				
	_	NEY SAME AS FORWARD JOURNEY.			
12.7	2207J52207EP1	0121012 - VRYHEID TO NKANDLA.			
	BLOODRIVER,C) PLAZA TAXI RANK INTO CHURCH STREET,AND JOIN R84,CC ONTINUE WITH THE SAME ROAD PASS NQUTHU CONTINUE E ROAD UNTIL NKANDLA TAXI RANK.		WITH THE SAME ROAD AND TURN LEFT INTO P54 AT HE SAME ROAD AND TURN RIGHT INTO FORT LUWIS,CONTINUE	
	RETURN JOURN	NEY: SAME AS FORWARD JOURNEY.			

		transport		GAZETTE		
9		Department: Transport		LGKZNG06-2022-MAY		
~	State of State	Province of KwaZulu-Natal		REGION: ALL		
1)	Application Nur	nber: APP0139805	2)	Gazette Number: LGKZNG06-2022-MAY		
3)	Applicant: CM M ID NO. 6303125 Association: AM		4)	Applicant Address: P.O BOX 1678 ESTCOURT		
5)	Existing Licenc ID NO. 39093003	e Holder: T A MBELE 226080	6)	3310 Existing Licence Holder Address: P O BOX 1678 ESTCOURT KWAZULU-NATAL 3310		
7)	Type of applica	tion: NORMAL TRANSFER	8)	Operating Licence Number: LGKZN0303000300		
9)	Vehicle Type: M	INIBUS	10)	1 X 15 (SEATED) + 0 (STANDING)		
11)	Region: UTHUK					
12.1	FROM AMANGW MOTEL A1310 N BONKUHLE HIG TOBROOMCLIFI MAYISEIA BOTT	KOMAKAZINI VIA BLOSE D1252, MJWAELI & MOYENI D21 H SCHOOL, BATA CO GO TO KWAMDAKANE, LINDOKUH FE TO ALEXANDR STREET INTO TAXI RANK. FROM ESTO	14, DLANGALA LE STORE, JA COURT TOW TORE, LINDO	ROADA1307, EMANGWENI ROAD L468, NKOMOKAZINI ROAD D1252. AIA STORE, CHOTHWANE PRIMARY SCHOOL, MDUNTSHINI, AFTA STORE, MAYISELA BOTTLE STORE GO TO 170 N PICK UP AT TAXI RANK, ALEXANDRA STREET, JOIN 170 TO KUHLE, BATA CO, JOIN1214 MOYENI, BONOKUHLE, MJWAYELI,		
12.2	2202EN2202EN0	00053932 - CHARTER SERVICE				
42.2	_		N ONLY. NO	PICKING UP OR SETTING DOWN OF PASSENGERS EN ROUTE.		
12.3	2202EN2202EN00053909 - LOSKOP TO EMMAUS FROM AMANGWE TRIBAL COURT (TAXI RANK), TAKE LEFT TO PIO, LOADING AND OFFLOADING PASSENGERS, PROCEED STRAIGHT UNTIL TAKE LEFT TO EMMAUS HOSPITAL, OFFLOADING ONLY, TAKE RIGHT TO EMMAUS TAXI RANK, OFFLOADING, LOADING PASSENGERS AND RETURN, FROM EMMAU					
12.4		RN RIGHT TO P10, STRAIGHT TO AMANGWE TRIBAL CO	URT TAXI RA	NK.		
12.4	2202EN2202EN00053916 - MNGONYANE TO ESTCOURT FROM MNGONYAMENI PASS KWAMAQWE TURN RIGHT TO JOIN DI282, PICK UP AT MADIPHIRI, BUTHELEZI GARAGE, MGANGENI AND OFF LOAD AT BATA SHOE COMPANY, LINDOHUHLE STORE, JAFTER STORE, ROSEDALE DRYCOAT, TESION, MERLY JOIN BROOMDIFF ROAD TO ALEXANDRA STREET AND ENTER ESTCOURT TAXI RANK AND RETURN ALONG THE SAME ROUTE.					
12.5	_	0053928 - LOSKOP TO DRAKENSBURG SUN				
	MJUREYELI PRI			GHT TO CHURIC, SAVEMORE, BONKHULE HIGH SCHOOL, DING AND OFF LOADING AT NESS HOTEL, CHAMPAGNE SPORT,		
12.6	2202EN2202EN0	00053917 - NGONYAMENI TO ESTCOURT				
	BOTTLE STORE DRYCOTT, TEN	, TURN RIGHT TO P10, OFFLOADING PASSENGERS, PAS	SS BATA SHC	GERS AT KWAMTHEMBU STORE, MNGUNI STORE, PASS MAYISELA JE COMPANY, LINDOKUHLE STORE, JAFTER STORE, ROSEDALE, TOWARDS TAXI RANK, OFFLOADING, LOADING PASSENGERS AND		
12.7	2001A12202EN1	0053912 - DRYCOTT TO ESTCOURT				
	SCHOOL, CLINIC KWAMKHWANA TURN RIGHT TO EPHANGWENI A TURN TO P10, M	FROM DRYCOTT TAKE P28, KWA NATHAM, TURN RIGHT D75 COTINA, PICK UP PASSENGERS AND OFF LOADING PASSENGERS AT TATAZELA HIGH SCHOOL, CLINIC, TURN RIGHT JOIN P28, SKHAKHANE STORE, BHEKUZULU PRIMARY SCHOOL, JOIN LOMODE ROAD 1384/5, PICK UP PASSENGERS AT KWAMKHWANAZI STORE, NEW CANAAN SCHOOL, PASS ROSEDALE, TURN LEFT JOIN P10, PICK UP AT DRYCOTT STORE, EMKHUNJINI AND TENSION, TURN RIGHT TO MAHLUBI HIGH SCHOOL, LOADING AND OFF-LOADING PASSENGERS, TURN BACK TO P10, TURN RIGHT TO JOIN BHONDWE EPHANGWENI AND BACK JOIN P10, AGAIN LOADING AT ENNERSDALE, TURN RIGHT TO SATABANE STORE, LOADING AND OFF-LOADING PASSENGERS, TURN TO P10, MOORLEIGH, JOIN BROOMCLIFF ROAD, TONGAAT MASONITE, TURN RIGHT TO ALADING ASTREET, TURN RIGHT TO HARDING STREET TO ESTCOURT HOSPITAL, TURN TO ESTCOURT TAXI RANK, PICK UP PASSENGERS AND LOADING PASSENGERS.				
		RT TAXI RANK TURN LEFT TO ALEXANDRA STREET, JOI AT MOERIGH, TENSION, DRYCOTT (CONDITION3 TO APP		FFE ROAD, TURN RIGHT TO JOIN PO, NO PICKING UP		
12.8	2001A12202DH1	0053910 - LOSKOP TO LADYSMITH				
	(WINTERTON), 1	FURN RIGHT STRAIGHT TO LADYSMITH, OFFLOADING P	ASSENGERS	AIGHT, TAKE RIGHT JOIN F600, STRAIGHT TO SPRINGFIELD , LOADING AND RETURN, STRAIGHT TO WINTERTON, TAKE DURT TAXI RANK, PICK UP PASSENGERS AND OFFLOADING		
12.9		0053911 - LOSKOP TO BERGVILLE				
		/E TRIBAL COURT (TAXI RANK), TAKE LEFT JOIN P10, LO. STRAIGHT TO BERGVILLE TAXI RANK, OFFLOADING PA		FURN RIGHT TO R600, STRAIGHT PASS WINTERTON, NO LOADING		
	RESTRICTION.					
	FROM BERGVIL TRIBAL COURT		DAD TO WINT	ERTON, BACK TO F600, TURN LEFT TO P10 BACK TO AMANGWE		
12.10	2202EN2202EN0	00053913 - WHITE MOUNTAIN POLICE STATION TO ESCO	DURT			
				E, DRIVE THROUGH BHEKUZULU AREA, PASS TATAZELA HIGH LEXANDRA STREET, TOWARDS TAXI RANK, LOADING PASSENGERS		
12.11	2001A12202EF0	0053914 - LOSKOP TO WINTERTON				
	FROM AMANGWE TRIBAL COURT (TAXI RANK), TAKE LEFT JOIN P10, LOADING AND OFF LOADING, TURN RIGHT TO R600, STRAIGHT TO WINTERTON, LOADING AND OFFLOADING, LOADING AT WINTERTON AND RETURN ALONG THE SAME ROUTE.					

		transport	GAZETTE
2345		Department:	
		Transport	
10	And	Province of KwaZulu-Nata	al REGION: ALL
12.12		0053915 - NKOMOKAZINI TO ESCOUR	
	STORE, ROSED	AZINI TAKE MOTEL ROAD, TURN LEF ALE, DRYCOTT, TENSION, MORLEGH, ND RETURN ALONG THE SAME ROU	T TO P10, OFFLOADING PASSENGERS, BATA SHOE COMPANY, LINDOKUHLE STORE, JAFTER , JOIN BROOMCLIFF ROAD TO ALEXANDRA STREET TOWARDS TAXI RANK, OFFLOADING, LOADING FE.
12.13	2001A12202EN1	0053918 - ROSEDALE TO ESTCOURT	
	STREET TOWAR	RDS TAXI RANK, OFFLOADING, LOADI	3HT TO P10, PASS DRYCOTT, TENSION, MORLEGH, JOIN BROOMCLIFF ROAD TO ALEXANDRA NG PASSENGERS AND RETURN ALONG THE SAME ROUTE.
12.14		0053919 - KWAVALA TO ESTCOURT	
	P10, OFFLOADIN	NG PASSENGERS, NO LOADING PASS LEGH, JOIN BROOMCLIFF ROAD TO A	HT TO JOIN DI252, BUTHELEZI GARAGE, PICK UP PASSENGERS AND LOADING TURN RIGHT JOIN ENGERS AT BATA SHOE COMPANY, LINDOKUHLE STORE, JAFTER STORE, ROSEDALE, DRYCOTT, LEXANDRA STREET TOWARDS TAXI RANK, OFFLOADING, LOADING PASSENGERS AND RETURN
12.15	2202EN2202EN0	00053920 - MADOLOBHENI TO ESTCOL	JRT
	MYANGWENI, E LOADING TURN STORE, ROSED	MADOLOBHENI, KWAVAL, MANDABEN RIGHT JOIN P10, OFFLOADING PASS	NZWQANE, SIMANGAMEHLO, LOADING PASSENGERS THERE, PASS HADEBE STORE, MAGQAWE, II, MADIPHINI, TURN RIGHT TO JOIN D/252, BUTHELEZI GARAGE, PICK UP PASSENGERS AND ENGERS, NO LOADING P[ASSENGERS AT BATA SHOE COMPANY, LINDOKUHLE STORE, JAFTEER JOIN BROOMCLIFF ROAD TO ALEXANDRA STREET TOWARDS TAXI RANK, OFFLOADING, LOADING TE.
12.16	2202EN2202EN0	00053921 - MANDEBENI TO ESTCOUR	ſ
	OFFLOADING PA	ASSENGERS, NO LOADING PASSENG	I D1252, BUTHELEZI GARAGE, PICK UP AND LOADING PASSENGERS, TURN RIGHT JOIN PI0, ERS AT BATA SHOE COMPANY, LINDOKUHLE STORE, JAFTER STORE, ROSEDALE, DRYCOTT, EXANDRA STREET TOWARDS TAXI RANK OFFLOADING, LOADING PASSENGERS AND RETURN.
12.17	2202EN2202EN0	0053922 - MAKEKENI TO ESTCOURT	
	JOIN P10, OFFLO DRYCOTT, TENS	DADING PASSENGERS, NO LOADING	IN D1252, BUTHELEZI GARAGE, PICK UP PASSENGERS AND LOADING PASSENGERS, TURN RIGHT PASSENGERS AT BATA SHOE COMPANY, LINDOKUHLE STORE, JAFTER STORE, ROSEDALE, ROAD TO ALEXANDRA STREET TOWARDS TAXI RANK, OFFLOADING, LOADING PASSENGERS AND
12.18	2202EN2202EN0	0053923 - NGODINI TO ESTCOURT	
	TURN RIGHT JO	IN P10, OFFLOADING PASSENGERS, YCOTT, TENSION, MORLEGH, JOIN BF	RIGHT TO JOIN DI252, BUTHELEZI GARAGE, PICK UP PASSENGERS AND LOADING PASSENGERS, NO LOADING PASSENGERS AT BATA SHOE COMPANY, LINDOKUHLE STORE, JAFTER STORE, ROOMCLIFF ROAD TO ALEXANDRA STREET TOWARDS TAXI RANK, OFFLOADING, LOADING
	MOERIGH, TENS	SION, DRYCOTT, ROSEDALE, JAPHTA	NDRA STREET, JOIN BROOMCLIFF ROAD, TURN RIGHT JOIN 190, NO PICKING PASSENGERS AT R STORE, BATA SHOE COMPANY, TURN LEFT JOIN 10252, PICK UP PASSENGERS AND RE, MADIPHINI TO NGODINI. (TO PROVIDE A RANK PERMIT)
12.19	2202EN2202EN0	0053924 - NYEZANE TO ESTCOURT	
	OFFLOADING PA	ASSENGERS, NO LOADING PASSENG LEGH, JOIN BROOMCLIFF ROAD TO A	GHT TO JOIN D1252, BUTHELEZI GARAGE, LOADING PASSENGERS, TURN RIGHT JOIN P10, ERS AT BATA SHOE COMPANY, LINDOKUHLE STORE, JAFTER, STORE, ROSEDALE, DRYCOTT, LEXANDRA STREET TOWARDS TAXI RANK OFFLOADING, LOADING PASSENGERS AND RETURN
12.20		00053925 - MQEDANDABA TO ESTCOL	
	STORE, SAVEM	ORE, CLINIC, BATA SHOE COMPANY, SION, MORLEGH JOIN BROOMCLIFF F	PASSENGERS THERE, JOIN P10, PASS DLANGALALA STORE, MDUNTSHINI, MJWAYELI, BHENGU KWAMDAKANE, LOSKOP POLICE STATION, LINDOKUHLE STORE, JAFTER STORE, ROSEDALE, KOAD TO ALEXANDRA STREET TOWARDS TAXI RANK, OFFLOADING, LOADING AND RETURN ALONG
	RETURN.		
			NDRA STREET, JOIN BROOMCLIFFE ROAD, TURN RIGHT 190, NO PICKING PASSENGERS AT RS AT ROSEDALE, JAPHTAR STORE, TURN RIGHT TO MQEDANDABA.
12.21	2202EN2202EN0	00053926 - TATANE TO ESTCOURT	
	LINDOKUHLE ST		NG PASSENGERS AT AMANGWE TAXI RANK, PASS BATA SHOE COMPANY, ALONG THE WAY, PASS O LOADING PASSENGERS AT DRYCOTT, TENSION, MORLEGH, JOIN BROOMCLIFF ROAD TO DING, LOADING PASSENGERS.
	RETURN.		
		TENSION, DRYCOTT, PICK UP PASSE	NDRA STREET, JOIN BROOMCLIFFE ROAD, TURN RIGHT JOIN P10, NO PICKING UP PASSENGERS NGERS AT ROSEDALE, JAPTHAR STORE, BATA SHOE COMPANY, STRAIGHT TO AMANGWE TRIBAL
12.22		0053927 - LOSKOP TO ESTCOURT	
	LOADING, BATA	SHOE CO. KWAMDAKANE, LOSKOP F	N D214 MJWAYELI PRIMARY SCHOOL BHENGU STORE. SAVE MOR STORE, CLINIC JOIN P10 POLICE STATION, LINDOKUHLE DRYCOTT STORE OFF- LOADING TENISIN MOONILIEGH TURN LEFT IN RIGHT JOIN ALEXANDRA STREET TURN RIGHT COME TO ESTCOURT.
	FROM ESTCOUR	RT TAXI RANK TURN LEFT TO PHILIP	STREET AND TURN RIGHT TO LOSKOP ROAD PO TO AMANGWE TAXI RANK AND RETURN.

		transport Department: Transport Province of KwaZulu-Natal		GAZETTE LGKZNG06-2022-MAY REGION: ALL	
1)	Application Nur	nber: APP0139808	2)	Gazette Number: LGKZNG06-2022-MAY	
3)	Applicant: MH M ID NO. 9201036 Association: OS		4)	Applicant Address: P.O BOX 80142 OSIZWENI 2952	
5)	Existing Licenc ID NO. 4706195	e Holder: MA MNTAMBHO 348089	6)	Existing Licence Holder Address: HOUSE NO 967 OSIZWENI KWAZULU-NATAL 2952	
7)	Type of applica LICENCE	tion: DECEASED TRANSFER AND NEW OPERATING	8)	Operating Licence Number: LGKZN0103000569	
9)	Vehicle Type: M	IINIBUS	10)	1 X 15 (SEATED) + 0 (STANDING)	
11)	Region: AMAJU	BA			
12.1	2100F521005B1	0047394 - NEWCASTLE TO NONGOMA			
	FROM NEWCASTLE TAXI RANK, LEFT KIRKLAND, RIGHT ALLEN STREET, LEFT N1, RIGHT MR483, RIGHT R34 LEFT R33 ONTO R69 RIGHT INTO R618 TO				
12.2	_	I RANK AND RETURN. 0047395 - NEWCASTLE TO EMPANGENI			
12.2				NTO ALLEN STREET, TURN LEFT INTO N1, TURN RIGHT INTO MR483,	
		TO R34, INTO THE TAXI RANK IN EMPANGENI AND RETURN.		ATO ALLEN STREET, TORN LET FINTO NI, TORN RIGHT INTO MIR403,	
12.3	2100F52100GN1	0047396 - NEWCASTLE TO NQUTHU			
	FROM NEWCASTLE TAXI RANK LEFT KIRKLAND RIGHT ALLEN STREET LEFT NI1 RIGHT MR483 RIGHT R34 ONTO NKANDE ROAD TO NQUTHU TAXI RANK AND RETURN.				
12.4					
	FROM NEWCASTLE TAXI RANK, LEFT KIRKLAND RIGHT ALLEN LEFT N11 LEFT MR483 RIGHT R34 LEFT R33 RIGHT DUMBE TAXI RANK IN PAULPIETERSBURG AND RETURN.				
12.5	2100F521004R1	0047398 - NEWCASTLE TO VRYHEID			
	FROM NEWCAS RETURN.	TLE TAXI RANK, LEFT INTO KIRKLAND RIGHT ALLEN STREE	T LEFT N	/IR483 RIGHT R34 LEFT R33 LEFT TO R33 VRYHEID TAXI RANK AND	
12.6	2100F52100H31	0047399 - NEWCASTLE TO DURBAN			
	RIGHT TO UMG	ENI ROAD DURBAN TAXI RANK AND RETURN.	GHT NI1,	LEFT N3, LEFT INTO ALICE STREET LEFT INTO ALBERT STREET	
12.7	2202BQ2207BP1	10189241 - NEWCASTLE TO DUNDEE			
40.0	_	TLE TAXI RANK, LEFT KIRKLAND, RIGHT ALLEN STREET, RIG	GHTN11,	LEFT R621 LEFT R68 TO DUNDEE TAXI RANK AND RETURN	
12.8		0047401 - NEWCASTLE TO DUNDEE			
12.9		TLE TAXI RANK, LEFT KIRKLAND RIGHT ALLEN STREET RIGH 0047402 - UTRECHT TO NEWCASTLE	HIN11L	EFT R621 LEFT R68 TO DUNDEE TAXI RANK AND RETURN.	
12.0		T TAXI RANK INTO R34, INTO MR483, INTO N11, INTO ALLEN S	STREET,	RIGHT INTO VOORTREKKER STREET TO TERMINAS STREET TAXI	
12.10		0047408 - OSIZWENI TAXI RANK TO UTRECHT TAXI RANK			
	FROM OSIZWEN	NI TAXI RANK, RIGHT INTO MR483, LEFT R34, RIGHT TO UTRE	ЕСНТ ТА	XI RANK AND RETURN.	
12.11	2100F62100F500	0047411 - MEMEZANI STORE TO NEWCASTLE (TERMINUS ST	REET TA	AXI RANK)	
	STREET, LEFT I	NI STORE, JOHNSTONE FARM, TURN RIGHT INTO MR483, TU NTO HARDING STREET, RIGHT INTO ALLEN STREET, LEFT IN EET TAXI RANK NEWCASTLE AND RETURN.	RN RIGH	HT INTO ALBERT WESSELS STREET, RIGHT INTO HARDWICK KLAND STREET, RIGHT INTO VOORTREKKER STREET, RIGHT INTO	
12.12	2202BS2100F60	0047418 - OSIZWENI TOP RANK P209 TO KWA-MDAKANE TAX	(I RANK		
	FROM OSIZWEN	NI TOP RANK P209 ROAD TO KWA-MDAKANE TAXI RANK AND	RETUR	N	
12.13	2100F57100LX1	0047419 - OSIZWENI TO MADADENI	_		
	_	NI TOWNSHIP ALL UNITS TO MADADENI TOWNSHIP ALL SEC	TIONS A	ND RETURN.	
12.14	FROM NEWCAS	FURNS LEFT INTO ALICE STREET THEN TURNS LEFT INTO A		TO ALLEN STREET THEN TURNS RIGHT INTO N1 THEN TURNS LEFT TREET THEN TURNS RIGHT INTO UMGENI ROAD DURBAN TAXI	
12.15	2202BQ22076I10	0189247 - NEWCASTLE TO NONGOMA			
	INTO MR483 TH AND RETURN.	EN TURNS RIGHT INTO R34 THEN TURNS LEFT INTO R33 TH		O ALLEN STREET THEN TURNS LEFT INTO N 1 THEN TURNS RIGHT O R69 THEN TURNS RIGHT INTO R618 TO NONGOMA TAXI RANK	
12.16	2202BQ2202BQ	00189240 - UTRECHT TO NEWCASTLE			
		T TAXI RANK INTO R34 THEN INTO MR483 THEN INTO N11 TH STREET TAXI RANK IN NEWCASTLE.	EN INTC	ALLEN STREET THEN RIGHT INTO VOORTREKKER STREET THEN	

T

 transport

 Department:

 Transport

 Province of KwaZulu-Natal

 12.17

 2202BQ2207GY10189245 - NEWCASTLE TO NQUTHU

GAZETTE LGKZNG06-2022-MAY REGION: ALL

	FROM NEWCASTLE TAXI RANK TURN LEFT INTO KIRKLAND THEN TURNS RIGHT INTO ALLEN STREET THEN TURNS LEFT INTO N1 THEN TURNS RIGHT INTO M483 THEN TURNS RIGHT INTO R34 ONTO NKANDE ROAD TO NQUTHU TAXI RANK AND RETURN.
12.18	2202BQ2207XJ10189246 - NEWCASTLE TO EMPANGENI
	FROM NEWCASTLE TAXI RANK, TURN LEFT INTO KIRKLAND STREET THEN TURN RIGHT INTO ALLEN STREET THEN TURN LEFT INTO N1 THEN TURN RIGHT INTO M483 THEN TURN RIGHT INTO R34 THEN TO THE TAXI RANK IN EMPANGENI AND RETURN.
12.19	2100F521004P10047400 - NEWCASTLE TO PIETERMARITZBURG
	FROM NEWCASTLE TAXI RANK, LEFT KIRKLAND, RIGHT ALLEN STREET, RIGHT NI 1, LEFT INTO N3 RIGHT INTO CHURCH STREET TO PIETERMARITZBURG TAXI RANK AND RETURN.

		transport Department: Transport		GAZETTE LGKZNG06-2022-MAY	
		Province of KwaZulu-Natal		REGION: ALL	
1)	Application Nun	nber: APP0139810	2)	Gazette Number: LGKZNG06-2022-MAY	
3)	Applicant: LN M ID NO. 98103004 Association: MC		4)	Applicant Address: P.O BOX 449 EMONDLO 3105	
5)	Existing Licence ID NO. NOT APP	e Holder: NOT APPLICABLE PLICABLE	6)	Existing Licence Holder Address: NOT APPLICABLE	
7)	Type of applicat	tion: NEW OPERATING LICENCE	8)	Operating Licence Number: LGKZN0803000345	
9)	Vehicle Type: M	INIBUS	10)	1 X 15 (SEATED) + 0 (STANDING)	
11)	Region: ZULULA	AND			
12.1	220710220710000	52189 - CHARTER SERVICE			
	FROM MONDLO	TAXI RANK TO POINT WITHIN THE PROVINCE OF KZN ONLY	. NO PIC	KING UP OR SETTING DOWN OF PASSENGERS EN ROUTE.	
12.2	2207I02207BP10	052178 - MONDLO TO DUNDEE			
	FROM MONDLO TAXI RANK, LEFT TO 3RD AVENUE TO GOBINSIMBI, PICKING UP PASSENGERS, JOINING P411 ROAD, PASS POLICE STATION TO GRACE, RIGHT TURN TO P54 TO BLOOD RIVER, TURN LEFT TO R33 TO KINGSLEY, TAYSIDE, PROCEED WITH P33 / R68 TO DUNDEE TAXI RANK AND BACK THE SAME ROUTE WITH PASSENGERS.				
12.3	2207I02206LS10	052177 - MONDLO TO DURBAN			
	STARTING POINT: MONDLO TAXI RANK, RIGHT TO3RD AVENUE, PICKING UP FROM ALL WARDS, JOINING P463, TURN RIGHT TO R34, PASS GLUCKSTADT TO MELMOTH, JOINING P68 TO NDUNDULU TO NKWALINI TO ESHOWE, TO GINGINDLOVU, RIGHT TO DOKODWENI TO N2, MANDINI TO ULTRA CITY STOP FOR REFRESHMENTS, START BACK TO N2, PASS STANGER, LEFT TO BALLITO, RIGHT TO M4, PASS UMHLANGA ROCKS, RIGHT TO ARGYLE, LEFT TO UMNGENI ROAD, OFFLOAD PASSENGERS AT DURBAN STATION, PROCEED AND TURN RIGHT TO BEREA ROAD TO N2, RIGHT OLD MAIN ROAD TO HILL STREET PINETOWN TAXI RANK, AND BACK TO EMONDLO TAXI RANK, THE SAME ROUTE.				
12.4	2207102207J5000	052179 - MONDLO TO VRYHEID			
	STARTING POINT: MONDLO TAXI RANK, TURN RIGHT TO3RD AVENUE, PROCEED TO P463, PICK UP PASSENGERS ON ALL WARDS, TURN LEFT TO R84, TURN RIGHT TO CRESCENT STREET, PASS MPOFINI SECONDARY SCHOOL, PASS VRYHEID STATION, PROCEED TO CHURCH STREET, DELIVERING PASSENGERS TO MASONS STREET, EAST STREET, HIGH STREET, PRESIDENT STREET, LANDROS STREET, DEPUTASIE STREET, WEST STREET, EMNE STREET, PARK STREET, EDWARD STREET, BACK TO CHURCH STREET AND CROSS UTRECHT STREET, TURN RIGHT TO SHOPRITE TAXI RANK, SECONI ROUTE ENTERING VRYHEID, FROM R34, PASS LAKE SIDE, PROCEEDDE TO EAST CROSS SOUTH STREET, UITLANDER, HEREN, AFRIKANER, BOREN, MARKET STREET, UTRECHT TO VRYHEID HOSPITAL AND PRISON, BACK TO EAST STREET, TURN RIGHT TO HLOBANE STREET, SMALL STREET, LANDROS STREET, LEFT TO UTRECHT STREET, RIGHT SHOPRITE TAXI RANK, BACK TO MONDLO ALONG THE SAME ROUTE.				
12.5	2207102202BQ10	052180 - MONDLO TO NEWCASTLE			
	RIVER STORE, C		EFT TO N	POLICE STATION, PROCEED TO R11, RIGHT TO P54, PASS BLOOD 11, TURN TO ALLEN STREET AT THE LAST ROBOT, TURN LEFT AND UTE.	
12.6	220710220710000	52182 - MONDLO TO NCOME PRISON			
	P258, RIGHT P54 RIGHT TO R34, J		CK TO P	RIGHT TO GOBINSIMBI STREET, PASS MONDLO POLICE STATION TO 54 TO BLOOD RIVER STORE, OFF LOAD AND LOAD PASSENGERS, 9RITE TAXI RANK, OFF LOAD PASSENGERS AND LOAD	
12.7	2207102207J5000	052183 - MVUZINI TO VRYHEID			
	FROM MVUZINI TAXI RANK, TURN LEFT TO UNNAMED DIRT ROAD, PASS EMADRESINI, PASS KWA MCHINSWAQNE CEMETRY, PROCEED TORD AVENUE TO P463, PICKING UP PASSENGERS ON ALL MONDLO WARDS, LEFT TO R4, RIGHT TO CRESCENT STREET, PASS MPOFINI SECONDARY SCHOOL, PASS VRYHEID STATION, PROCEED TO CHURCH STREET, RIGHT TO LANDROS STREET, RIGHT TO SHOPRITE TAXI RANK, BACK TO MVUZINI TAXI RANK THE SAME ROUTES.				
12.8	2207102207J5000	052184 - MONDLO TO MHLONGO FARM			
		TAXI RANK, PICK UP PASSENGERS, TURN RIGHT TO3RD A E TO MHLONGO FARM TAXI RANK, OFF LOAD AND LOAD PA		EFT TO GOBINSIMBI STREET, JOIN 1258, LEFT D1360, LEFT TO RS, RETURN TO MONDLO THE SAME ROUTES.	
12.9	220710220710000	52186 - MONDLO TO MVUNYANE			
		FROM MONDLO TAXI RANK, LOAD PASSENGERS, RIGHT TO3RD AVENUE, TURN LEFT TO GOBINSIMBI STREET, JOIN 1258, LEFT TO P199, LEFT TO D1303, TURN RIGHT TO D1309, LEFT A3470 TO MVUNYANE, OFF LOAD AND LOAD PASSENGERS, RETURN TO MONDLO TAXI RANK VIA THE SAME			
12.10	2207I02207GY10	052181 - MONDLO TO NQUTU			
	NTABABOMVU,	TURN LEFT TO P54, PROCEED TO NQUTU, TURN LEFT TO TA		CEED TO P258, PASS KWAMANYATHI BOTTLE STORE, PASS K, RETURN BACK WITH PASSENGERS THE SAME ROUTE.	
12.11	2207102207J5000	052185 - MONDLO TO BLOODRIVER			
	FROM MONDLO TAXI RANK, PICK UP PASSENGERS, TURN RIGHT INTO3RD AVENUE, TURN LEFT INTO GOBINSIMBI STREET, PASS POLICE STATION INTO P258, PASS GRACE, RIGHT P54, LEFT INTO BLOOD RIVER TAXI RANK, OFF LOAD AND PICK UP PASSENGERS, RETURN BACK TO MONDLO TAXI RANK ALONG THE SAME ROUTE				

		transport Department: Transport Province of KwaZulu-Natal		GAZETTE LGKZNG06-2022-MAY REGION: ALL
1)	Application Nun	nber: APP0139818	2)	Gazette Number: LGKZNG06-2022-MAY
3)	Applicant: SZ M ID NO. 40101754 Association: ZA		4)	Applicant Address: P.O BOX1492 POT SHEPSTONE GAMALAKHE 4240
5)	Existing Licence ID NO. NOT APF	e Holder: NOT APPLICABLE LICABLE	6)	Existing Licence Holder Address: NOT APPLICABLE
7)	Type of applicat	ion: NEW OPERATING LICENCE	8)	Operating Licence Number: LKNKZN0127933
9)	Vehicle Type: M	NIBUS TAXI	10)	1 X 9-16 (SEATED) + 0 (STANDING)
11)	Region: UGU-OG	GWINI		
12.1	FROM ASSISI TA BOSTON DRIFT BACK.STOPPINC FOLLOWING AR ESILENGENI, MF EZIMBALINI, POF ONTO ST FAITH: UMZIMKHULU R PROCEED TOW, BACK.STOPPINC FOLLOWING ARI ESILENGENI, MF	ROAD CROSS UMZIMKHULU RIVER, TURN LEFT TO POINTS:FROM ASSISI TAXI RANK MGOLOMI TURN ASS: ASSISI, MANGQUZUKA SCHOOL, KWAMAVUNC ONGWANE ZULU, STINI, SHESHISA, MAKHOWENI, RT SHEPSTONE, AN BACK.ALTERNATIVE: ASSISI T. S ROAD PROCEED ALONG WITH ST FAITHS ROAD T VER TURN RIGHT TO JOIN UMZIMKHULU SUGAR M RDS PORT SHEPSTONE, TURN LEFT PASS BYTE C POINTS:FROM ASSISI TAXI RANK MGOLOMI TURN LAS: ASSISI, MANGQUZUKA SCHOOL, KWAMAVUNC	KOIN UMZIMKHU I LEFT ONTO ST F GUZA, CHIEF ROA TURN LEFT MASII AXI RANK TO POF FOWARDS PORT 3 IILL ROAD TOWAF GARAGE, TAJ HOT GUZA, CHIEF ROA TURN LEFT MASII	FAITHS ROAD TOWARDS PORT SHEPSTONE, TURN RIGHT ONTO LU SUGAR MILL ROAD TOWARDS PORT SHEPSTONE TAXI AN AITHS ROAD, PICKING UP AND DROPPING OF PASSENGERS IN THE D, MPAKAMENI, KWA MCHUNU, VUSHABA, GREENSIDE DAWANE, LOUISIANA, THANELA, EBRIDGINI, ESIBHANANENI, TS SHEPSTONE, TUA MARBURGFROM ASSISI TAXI RANK, TURN LEFT SHEPSTONE, TUN IGHT ONTO BOSTON DRIFT ACROSS RDS MARBURG, TURN LEFT ONTO Nº MAIN HARING ROAD, TEL, TURN LEFT ONTO PORT SHEPSTONE TAXI RANK, AND AITHS ROAD, PICKING UP AND DROPPING OF PASSENGERS IN THE D, MPAKAMENI, KWA MCHUNU, VUSHABA, GREENSIDE DAWANE, LOUISIANA, THANELA, EBRIDGINI, EMSHININI, EMTHINI, EL, PORT SHEPSTONE TAXI RANK AND BACK.

		transport Department: Transport Province of KwaZulu-Natal		GAZETTE LGKZNG06-2022-MAY REGION: ALL
1)	Application Nun	nber: APP0139855	2)	Gazette Number: LGKZNG06-2022-MAY
3)	ID NO. 2020/624	WNARAINS TAXIS 531/07 PINGO MOBENI TAXI ASSOCIATION	4)	Applicant Address: 4 MARIGOLD AVENUE ISIPINGO HILLS ISIPINGO 4133
5)	Existing Licence ID NO. 62120957	e Holder: R PILLAY 145087	6)	Existing Licence Holder Address: 37 PARDY ROAD ISIPINGO HILLS 4133
7)	Type of applicat	tion: NORMAL TRANSFER	8)	Operating Licence Number: LGKZN1103001146
9)	Vehicle Type: M	INIBUS	10)	1 X 15 (SEATED) + 0 (STANDING)
11)	Region: NINGIZ	MU 1		
12.1	ISIPINGO TO MO FROM APPROVE SOUTH COAST F ROUTE:1.2. FRO	ED MUNICIPALI RANK A IN ISIPINGO NORTH ONTO C ROAD DIRECT TO APPROVED MUNICIPAL RANK 32 M APPROVED MUNICIPAL RANK ?A? IN ISIPINGO N	? IN MOBENI DRO ORTH ONTO OLD	SIPINGO, RIGHT ONTO OLD SOUTH COAST ROAD, RIGHT ONTO OPPING AND PICKING PASSENGERS AND RETURN.ALTERNATIVE MAIN ROAD ISIPINGO RIGHT ONTO POROSPECTON ROAD, LEFT ENI DROPPING AND PICKING PASSENGERS AND RETURN.
12.2	FROM APPROVE COAST ROAD, L			SIPINGO, RIGHT ONTO PROSPECTON ROAD, LEFT ONTO SOUTH ITO CROWE ROAD TO CLAIRWOOD HOSPITAL DROPPING AND

1		transport		GAZETTE		
2		Department:				
		Transport				
	AND STREET	Province of KwaZulu-Natal		REGION: ALL		
1)	Application Nur	nber: APP0139866	2)	Gazette Number: LGKZNG06-2022-MAY		
3)	Applicant: NA N ID NO. 96033102 Association: IN		4)	Applicant Address: 170 AMATIKWE ARE INANDA		
5)	Existing Licenc ID NO. 66032204	e Holder: MN NCANANA 485085	6)	4310 Existing Licence Holder Address: 170 AMATIKWE AREA 1 INANDA		
				4310		
7)			8)	Operating Licence Number: LGKZN1403002808		
9) 11)	Vehicle Type: M Region: GREAT		10)	1 X 14 (SEATED) + 0 (STANDING)		
12.1		0054647 - EMTSHEBHENI TO KWA-MASHU CROSSROADS				
12.2		BENI TAXI, RIGHT ALONG M25, RIGHT MALANDELA ROAD 0054662 - EMTSHEBHENI TO KWA-MASHU MENS HOSTEL		CROSSROADS TAXI RANK.		
		BENI TAXI RANK TO KWAMASHU MENS HOSTEL RIGHT T HE END POINT AT THE INTERSECTION OF JABULA ROAD		ELA ROAD, LEFT INTO MUSA ROAD, LEFT INTO JABULA ROAD AND OZO ROAD.		
12.3	22060A22060A00054664 - FROM EMTSHEBENI TAXI RANK USING ROUTE TO M25 EMTSHEBHENI TAXI RANK AND TO AREAS DESCRIBED ABOVE TO TONGAAT TAXI RANK PROCEED ALONG NTOKOZO ROAD, RIGHT MUSA ROAD, RIG MALANDELA ROAD, INTO HANSLET ROAD, RIGHT ABERDARE DRIVE, RIGHT PHOENIX HIGHWAY, PASS MAHATMA GHANDI MEMORIAL HOSPITAL LEFT R102, TURN RIGHT PHOENIX HIGHWAY, LEFT R02, RIGHT INANDA ROAD, LEFT IRELAND STREET, DROP OFF AT VERULAM TAXI RANK, TURN AROUND AT THE RANK AND PROCEED ON IRELAND STREET, RIGHT INANDA, RIGHT R02, LEFT INTO MARKET LANE AND PROCEED TO TONGAAT TAXI RANK AND RETURN BACK ON THE SAME ROUTE TO VERULAM TAXI RANK PROCEED ALONG NTOKOZO ROAD, RIGHT MUSA ROAD, RIGHT MALANDELA ROA RIGHT INTO M25 ALONG M25, LEFT INTO R102, TURN RIGHT PHOENIX HIGHWAY, LEFT INTO R02, RIGHT INANDA ROAD, LEFT TURN IRELAND STREET DROP OFF AT VERULAM TAXI RANK AND RETURN THE SAME ROUTE.					
12.4	FROM EMTSHE	22060A2206MY00181490 - INANDA TO BRIDGE CITY FROM EMTSHEBHENI TAXI RANK ALONG M25 TURN RIGHT TO DALMENY ROAD,LEFT TO RAILWAY ROAD,LEFT TO RAILWAY ROAD TO BRIDGE CITY OFF LOADAND PICK UP PASSENGERS BACK TO RAILWAY ROAD RIGHT TO DLMENY ROAD TAKE LEFT TO M25 BACK TO EMTSHEBHENI TAXI RANK.				
12.5	220BGR220BGR00194094 - EMTSHEBHENI PICK UP POINTS.					
	PICK UP POINT	ONE.				
		BHENI TAXI RANK ON M25 PROCEED TO P138 LEFT TO KI)AD, JOIN P138, TURN RIGHT TO M25 AND BACK EMTSHE		ZULU ROAD, PROCEED TO NAMIBIA FROM NAMIBIA BACK TO I RANK.		
	PICK UP POINT	TWO.				
	DALMENY MAIN	ROAD TURN RIGHT TO P138 JOIN M25 BACK TO EMTSHE		AIN ROAD UNTIL EMEPHINI DAM, FROM EMEPHINI DAM BACK TO I RANK.		
	PICK UP POINT					
		3HENI TAXI RANK ON M25, STRAIGHT TO P138 TURNING / 25 BACK TO EMTSHEBHENI TAXI RANK.	AT THE INTI	ERSECTION P138 AND MOLWENI ROAD AT GWALA'S HOUSE BACK		
12.6		00194096 - EMTSHEBHENI TO EMTSHEBHENI				
		3HENI TAXI RANK ON M25, STRAIGHT TO P138, TURN RIG RIGHT M27, LEFT M25 AND RIGHT INTO EMTSHEBHENI T.		IAMED ROAD, PASS OLD POST OFFICE UNTIL GOGO VUMA STORE,		
	PICK UP POINT	TWO.				
	FROM EMTSHEE M25 BACK TO E) CONGO A	ND RETURN BACK UNNAMED ROAD TURN RIGHT TO M27 RIGHT TO		
	PICK UP POINT	THREE.				
		BHENI TAXI RANK ON M25, RIGHT TO M27, LEFT ON UNNA 25 BACK TO EMTSHEBHENI TAXI RANK.	MED ROAD	UNTIL NYONITHWELENYE AND RETURN TO UNNAMED ROAD BACK		
	PICK UP POINT					
				E EXTENSION, PASS MBONAMBI GENERAL DEALER UNTIL SS ER, LEFT TO №7 JOIN M25 BACK TO EMTSHEBHENI TAXI RANK.		
	PICK UP POINT					
	EMTSHEBHENI	TAXI RANK.	D ETAFULE	NI/ EKUKHANYENI AND RETURN BACK TO M27 JOIN M25 BACK TO		
	PICK UP POINT					
	FROM NGOQOK	AZI JOIN UNNAMED ROAD LEFT TO M27 JOIN M25 BACK	EMTSHEBH			
12.7	22060A22060A00054665 - EMTSHEBENI TO MOLWENI VIA EMEPHINI & GWALA 'S HOUSE FROM EMTSHEBHENI TAXI RANK ON M25, STRAIGHT TO P138, LEFT DALMEY MAIN ROAD UNTIL EMEPHINI DAM AND RETURN BACK ON THE SAME ROUTE. FROM EMTSHEBHENI TAXI RANK M25, STRAIGHT TO P138 TURNING AT THE INTERSECTION P138 AND MOLWENI ROAD AT GWALAS HOUSE AND RETURN BACK ON THE SAME ROUTE.					

		transport Department: Transport Province of KwaZulu-Natal	GAZETTE LGKZNG06-2022-MAY REGION: ALL		
12.8	KZPRERC27160	82 - EMTSHEBHENI TO KWAMASHU TAXI RANK			
	108466 PICK UP PASSENGERS, I SET DOWN PAS	PASSENGERS, THEN LEFT TO CURNICK NDLOVU HIGHWA	PICK UPMPASSENGERS, LEFT TO108818 PICK UP PASSSENGERS, RIGHT TO AY PICK UP PASSENGERS, LEFT TO NTOMBI BIKO STREET PICK UP , LEFT TO NTOMBI STREET, LEFT TO M25, LEFT TO INDUSTRIAL PARK ROAD ENGERS, INTO HUNSLET DRIVE, JOIN MALANDELA ROAD, RIGHT TO TE.		
12.9	9 KZPRERC2716131 - EMTSHEBHENI TO KWA MASHU HOSTEL				
	108466 PICK UP LEFT TO XOLAN MALANDELA RC	PASSENGERS, LEFT TO CURNICK NDLOVU HIGHWAY PIC II MNGADI AVENUE PICK UP PASSENGERS, LEFT TO NTON	PICK UP PASSENGERS, LEFT TO108818 PICK UP PASSENGERS, RIGHT TO K UP PASSENGERS, LEFT TO NTOMBI BIKO STREET PICK UP PASSENGERS, ABI STREET, LEFT TO M25 PICK UP AND SET DOWN PASSENGERS, LEFT TO VN PASSENGERS, LEFT TO JABULA ROAD, JOIN NTOKOZO ROAD INTO		
12.10	KZPRERC27161	80 - EMTSHEBHENI TO MOUNT EDGECOMBE			
	108466 PICK UP LEFT TO XOLAN SIPHOSETHU R	PASSENGERS, LEFT TO CURNICK NDLOVU HIGHWAY PIC II MNGADI AVENUE PICK UP PASSENGERS, LEFT TO NTON	PICK UP PASSENGERS LEFT TO 108818 PICK UP PASSENGERS, RIGHT TO K UP PASSENGERS, LEFT TO NTOMBI BIKO STREET PICK UP PASSENGERS, IBI STREET, LEFT TO N25, TO R102, PASS WHITEHOUSE, RIGHT TO SET DOWN PASSENGERS TO GOLF COURSE DRIVE, LEFT TO SIPHOSETHU AXI RANK AND RETURN ON THE SAME ROUTE.		
12.11	KZPRERC27162	29 - EMTSHEBHENI TO PHOENIX PLAZA			
	108466 PICK UP LEFT TO XOLAN RIGHT TO FERN	PASSENGERS, LEFT TO CURNICK NDLOVU HIGHWAY PIC II MNGADI AVENUE PICK UP PASSENGERS, RIGHT TO JUB	PICK UP PASSENGERS, LEFT TO108818 PICK UP PASSENGERS, RIGHT TO K UP PASSENGERS, LEFT TO NTOMBI BIKO STREET PICK UP PASSENGERS, A BLOSE STREET PICK UP PASSENGERS, RIGHT TO PAT MARSHALL STREET, JERS, LEFT TO LENHAM DRIVE, LEFT TO PHOENIX HIGHWAY, RIGHT TO O RETURN ON THE SAME ROUTE.		

			transport Department: Transport Province of KwaZulu-Natal		GAZETTE LGKZNG06-2022-MAY REGION: ALL		
1)) /	Application Num	nber: APP0139903	2)	Gazette Number: LGKZNG06-2022-MAY		
3)	<u> </u>	Applicant: EN KI D NO. 76030362 Association: MA		4)	Applicant Address: P.O. BOX 9202 SUNDUMBILI KWA ZULU NATAL		
5)		Existing Licence D NO. NOT APP	Holder: NOT APPLICABLE LICABLE	6)	4491 Existing Licence Holder Address: NOT APPLICABLE		
7)		Type of applicat	ion: NEW OPERATING LICENCE	8)	Operating Licence Number: LKNKZN0126538		
9)		/ehicle Type: MI		10)	1 X 9-16 (SEATED) + 0 (STANDING)		
1		Region: ILEMBE		,			
12	2.1	FROM MANDINI	0047487 - MANDINI TAXI RANK TO MELMOTH TAXI RANK TAXI RANK USE THE OUTWARD ROUTES AS STATED IN RC IGHT INTO VICTORIA STREET AND THEN TURN LEFT INTO		OVE THEN ALONG R66/ R34 MELMOTH BECOMING PIET RETIEF H TAXI RANK.		
			I TAXI RANK TURN RIGHT INTO VICTORIA STREET AND LE THE STARTING POINT USING THE SAME FORWARD ROU		PIET RETIEF STREET BECOMING R66 PROCEED ALONG		
12	2.2	FROM MANDINI	047489 - MANDINI TAXI RANK TO ULUNDI TAXI RANK TAXI RANK USE THE OUTWARD ROUTES AS STATED IN RC HIGHWAY IN ULUNDI TURN RIGHT INTO PRINCESS MAGOO		OVE THEN ALONG R66/ R34 BECOMING R66 WHICH CHANGES INTO T THEN LEFT INTO ULUNDI TAXI RANK.		
				THEN LE	FT INTO KING DINIZULU HIGHWAY BECOMING F66 THEN DRIVE		
12	2.3	2206WA22071T10	0047514 - MANDINI TO ESHOWE				
		FROM MANDINI TAXI RANK TURN LEFT INTO ROAD NO.P459 BECOMING WHITE STREET AT ISITHEBE WHICH ALSO CHANGES INTO ROAD NO.P265, PROCEED ALONG AND TURN LEFT AND JOIN R102, TURN LEFT AND PROCEED ALONG R66, TURN LEFT INTO ROAD NO.P323 BECOMING JOHN ROSS HIGHWAY THEN RIGHT INTO OSBORNE ROAD AND INTO A ROAD WHICH LEADS TO ESHOWE TAXI RANK.					
		ALTERNATIVE ROUTE: FROM MANDINI TAXI RANK TURN RIGHT INTO ROAD NO.459 TURN LEFT INTO ROAD NO. 258 PROCEED STRAIGHT AND TURN LEFT INTO R102 THEN DRIVE ALONG AS STATED ABOVE TO THE FINAL DESTINATION.					
		ALTERNATIVELY: DRIVE ALONG ROAD NO.258 AND TURN LEFT INTO N2 FREE WAY THEN LEFT INTO R66 ESHOWE DIRECTION AND PROCEED ALONG R66 THEN LEFT TURN INTO KANGELA ROAD AND LEFT TURN IN TO MANGOSUTHU BUTHELEZI DRIVE AND LEFT INTO OSBORNE ROAD THEN RIGHT INTO A ROAD WHICH LEADS TO ESHOWE TAXI RANK.					
		REVERSE ROUTE: FROM ESHOWE TAXI RANK TURN LEFT INTO MAIN ROAD THEN RIGHT INTO JOHN ROSS HIGHWAY BECOMING ROAD NO.F323 AND THEN DRIVE BACKWARDS USING THE SAME FORWARD ROUTE OR FROM JOHN ROSS HIGHWAY PROCEED INTO OSBORNE ROAD, THEN RIGHT INTO MANGOSUTHU BUTHELEZI DRIVE AND RIGHT INTO KANGELA ROAD THEN RIGHT INTO R66 AND DRIVE BACKWARDS USING THE SAME FORWARD ROUTE.					
12	2.4	FROM MANDINI	0047515 - UNIVERSITY PARK TO REKENS/ISITHEBE, SUND TAXI RANK DRIVE ALONG AS DETAILED IN ROUTE2 ABOVE RIVE ALONG ALL THE MAIN STREETS SUCH AS YELLOW S	THEN AT	ISITHEBE TURN LEFT INTO BLUE STREET THEN GO ALONG GREEN		
		RETURN ROUTE FROM AGREED SAME FORWARE	JPON PICK-UP POINTS IN ISITHEBE INDUSTRIAL AREA DR	IVE ALON	G ALL MAIN STREETS BACK TO THE STARTING POINT USING THE		
12	2.5	2206WA2206W900047516 - MANDINI TAXI RANK TO MTUBATUBA TAXI RANK FROM MANDINI TAXI RANK USE THE OUTWARD ROUTES MENTIONED IN ROUTE 2 ABOVE THEN ALONG ROAD NO. 258 TURN LEFT AND PROCEED ALONG N2 FREE WAY. DRIVE ALONG N2 AND AFTER PASSING KWAMSANE TOWNSHIP TURN RIGHT INTO ROAD NO. 237/ R618 PROCEED ALONG THEN TURN LEFT INTO RIVERVIEW ROAD AND THEN RIGHT INTO INYATHI ROAD RIGHT AGAIN INTO INKOSI MTUBATUBA ROAD THEN PROCEED STRAIGHT TO THE TAXI RANK.					
		RETURN ROUTE FROM MTUBATU THE SAME FORV	BA TAXI RANK DRIVE ALONG INKOSI MTUBATUBA ROAD T	HE TURN	LEFT INTO INYATHI ROAD AND THEN DRIVE BACKWARDS USING		
12	2.6	2206WA2206W90	0047517 - MANDINI TAXI RANK TO NONGOMA				
		BECOMING KING	TAXI RANK USE THE OUTWARDS ROUTES AS STATED IN F 5 DINIZULU HIGHWAY IN ULUNDI WHICH CHANGES BACK T MA STILL ALONG THE SAME ROUTE TURN LEFT INTO NOM	O R66 AF	TER PASSING ULUNDI,		
		REVERSE ROUT	Ε.				
		FROM NONGOMA TAXI RANK TURN RIGHT INTO R66 THEN PROCEED STRAIGHT TO THE STARTING POINT USING THE SAME FORWARD ROUTE.					

		transport Department: Transport Province of KwaZulu-Natal	GAZETTE LGKZNG06-2022-MAY REGION: ALL		
12.7	2206WA2202H11	10047518 - MANDINI TO EMPANGENI			
	NO.P459 BECOM BECOMES GRAM	/ING WHITE STREET AT ISITHEBE AND PROC NTHAM HIGHWAY THEN TURN RIGHT TOWAR	459 THEN JOIN ROAD NO.258 TOWARDS R102 NORTHWARDS OR DRIVE ALONG ROAD EED ALONG AS DETAILED ABOVE IN ROUTEZ TOWARDS R102,AT EMPANGENI R102 DS FOURTH AVENUE CIRCLE THEN LEFT AND DRIVE ALONG TANNER ROAD THEN RIGHT (A AND FINALLY LEFT INTO A LONG DISTANCE TAXI RANK.		
	REVERSE ROUT	E.			
		ENI TAXI RANK JOIN TANNER ROAD THEN TU D ROUTE TO DRIVE BACK TO THE STARTING	RN LEFT AND DRIVE INTO FOURTH AVENUE CIRCLE AND PROCEED ALONG R 02, USE THE POINT.		
12.8	2206WA2207XJ10047520 - MANDINI TAXI RANK TO EMPANGENI TAXI RANK FROM MANDINI TAXI RANK TO EMPANGENI TAXI RANK, TURN RIGHT FROM MANDINI ROBOT, TURN LEFT INTO R02 (N2), TURN RIGHT USING TANNER ROAD TO EMPANGENI TAXI RANK DROP OFF AND PICK UP AT THE RANK, BACK TO MANDINI USING THE SAME ROUTE				
12.9	2206WA1205GJ10047523 - MANDINI TO STANGER				
		GER TURN RIGHT INTO LINK STREET AND R	S AS DETAILED IN ROUTE1 ABOVE THEN AT AN INTERSECTION OF R02 AND BLYTHEDALE GHT AGAIN JOINING BALCOMB STREET THEN LEFT INTO STANGER TAXI RANK. RETURN		
12.10	FROM MANDINI	0047527 - MANDINI TAXI RANK TO MKUZE TA TAXI RANK MAKE USE OF OUTWARDS ROUT OVE AND ARRIVE AT MKUZE TAXI RANK.	(I RANK ES AS DETAILED IN ROUTES8 & 9 ABOVE, THEN ALONG R102 PROCEED ALONG AS STATED		
12.11	FROM MANDINI TURN LEFT INTO BLYTHEDALE BI LEFT INTO M4, 1 ROAD. PROCEE SMITH STREET	D ROAD NO.258 THEN PROCEED ONTO AN OI EACH DRIVE ALONG R74 AND THEN JOIN INTT IHEN PROCEED TOWARDS THE CITY CENTRI D ALONG AND TURN RIGHT INTO LEOPOLD S	AXI RANK ROAD FROM THE RANK THEN TURN RIGHT INTO ROAD NO.1459, DRIVE ALONG THEN I RAMP TO R102, TURN LEFT SOUTHWARDS ALONG R102.AT STANGER TURN LEFT INTO IN2 FREEWAY. PROCEED ALONG Nº FREEWAY AND TURN LEFT AT UMHLANGA INTO M1 ALONG M& AND TURN RIGHT INTO M17W ARGYLE ROAD THEN LEFT INTO R102 UMGENI TREET THEN LEFT MARKET ROAD AND THEN JOIN WILLIAMS ROAD. TURN RIGHT INTO INTO ALICE STREET AND THEN LEFT INTO ALBERT STREET AND PARK ON THE RIGHT		
	CLOETE JUNCT PROCEED ALON	TAXI RANK PROCEED AS STATED ABOVE IN ION TURN LEFT INTO N3 TOWARDS EAST THE	ROUTE1.ALONG ROAD NO 258 TURN RIGHT INTO N2 FREEWAY DRIVE ALONG AND AT E.B. IN JOIN OLD DUTCH ROAD BECOMING ALICE STREET THEN RIGHT INTO MARKET ROAD ITATION THEN PROCEED ALONG WILLIAMS ROAD AND TURN RIGHT INTO SMIT STREET DN.		
	PROCEED STRA	R'S CENTRE TAXI RANK EITHER RIGHT INTO U	IMGENI ROAD TURN RIGHT INTO LEOPOLD STREET AND JOIN CANONGATE ROAD THEN VRDS USING THE SAME FORWARD ROUTE AS STATED ABOVE OR DRIVE ALONG UMGENI ABOVE.		

		transport Department: Transport Province of KwaZulu-Natal		GAZETTE LGKZNG06-2022-MAY REGION: ALL		
1)	Application Nun	nber: APP0139922	2)	Gazette Number: LGKZNG06-2022-MAY		
1	Applicant: PM M ID NO. 60110355	IAZIBUKO	4)	Applicant Address: P O BOX 13016 OSIZWENI KWA-ZULU NATAL 2952		
5)	Existing Licence ID NO. NOT APP	B Holder: NOT APPLICABLE PLICABLE	6)	Existing Licence Holder Address: NOT APPLICABLE		
7)	Type of applicat	ion: NEW OPERATING LICENCE	8)	Operating Licence Number: LGKZN0103000623		
9)	Vehicle Type: M		10)	1 X 15 (SEATED) + 0 (STANDING)		
11)	Region: AMAJU		,			
12.1	2100F521005B10	047394 - NEWCASTLE TO NONGOMA				
		TLE TAXI RANK, LEFT KIRKLAND, RIGHT ALLEN STREET, RANK AND RETURN.	LEFT NI 1, R	IGHT MR483, RIGHT R34 LEFT R33 ONTO R69 RIGHT INTO R618 TO		
12.2	2100F52100M110	0047397 - NEWCASTLE TO DUMBE				
		FROM NEWCASTLE TAXI RANK, LEFT KIRKLAND RIGHT ALLEN LEFT N11 LEFT MR483 RIGHT R34 LEFT R33 RIGHT DUMBE TAXI RANK IN PAULPIETERSBURG AND RETURN.				
12.3	2100F521004R10047398 - NEWCASTLE TO VRYHEID					
	FROM NEWCAS	TLE TAXI RANK, LEFT INTO KIRKLAND RIGHT ALLEN STR	REET LEFT N	IR483 RIGHT R34 LEFT R33 LEFT TO R33 VRYHEID TAXI RANK AND		
12.4	2100F52100H310	047399 - NEWCASTLE TO DURBAN				
		TLE TAXI RANK, LEFT KIRKLAND, RIGHT ALLEN STREET, INI ROAD DURBAN TAXI RANK AND RETURN.	RIGHT NI 1,	LEFT N3, LEFT INTO ALICE STREET LEFT INTO ALBERT STREET		
12.5		0189241 - NEWCASTLE TO DUNDEE				
	FROM NEWCAS	FROM NEWCASTLE TAXI RANK, LEFT KIRKLAND, RIGHT ALLEN STREET, RIGHT NI1, LEFT R621 LEFT R68 TO DUNDEE TAXI RANK AND RETURN				
12.6	2100F521003Q10047402 - UTRECHT TO NEWCASTLE					
	FROM UTRECHT TAXI RANK INTO R34, INTO MR483, INTO N11, INTO ALLEN STREET, RIGHT INTO VOORTREKKER STREET TO TERMINAS STREET TAXI RANK IN NEWCASTLE.					
12.7	2202BS2100F600	0047408 - OSIZWENI TAXI RANK TO UTRECHT TAXI RANK	(
	FROM OSIZWEN	I TAXI RANK, RIGHT INTO MR483, LEFT R34, RIGHT TO U	TRECHT TA	XI RANK AND RETURN.		
12.8	2202BS2100F500047416 - OSIZWENI TAXI RANK OB1 TO NEWCASTLE (TERMINUS STREET TAXI RANK)					
	FROM OSIZWENI TAXI RANK OB1 STREET, TURN LEFT INTO MR483, RIGHT INTO ALBERT WESSELS STREET, RIGHT INTO HARDWICK, LEFT INTO HARDING STREET, RIGHT INTO ALLEN STREET, LEFT INTO KIRKLAND STREET, RIGHT INTO VOORTREKKER STREET, RIGHT INTO TERMINUS STREET TAXI RANK NEWCASTLE AND RETURN.					
12.9	2202BQ2207GY1	0189245 - NEWCASTLE TO NQUTHU				
		TLE TAXI RANK TURN LEFT INTO KIRKLAND THEN TURNS EN TURNS RIGHT INTO R34 ONTO NKANDE ROAD TO NQ		O ALLEN STREET THEN TURNS LEFT INTO N1 THEN TURNS RIGHT RANK AND RETURN.		
12.10	2202BQ2207XJ1	0189246 - NEWCASTLE TO EMPANGENI				
		TLE TAXI RANK, TURN LEFT INTO KIRKLAND STREET THI 183 THEN TURN RIGHT INTO R34 THEN TO THE TAXI RAN		GHT INTO ALLEN STREET THEN TURN LEFT INTO N1 THEN TURN NGENI AND RETURN.		
12.11	2100F521004P10	047400 - NEWCASTLE TO PIETERMARITZBURG				
	FROM NEWCASTLE TAXI RANK, LEFT KIRKLAND, RIGHT ALLEN STREET, RIGHT NI 1, LEFT INTO N3 RIGHT INTO CHURCH STREET TO PIETERMARITZBURG TAXI RANK AND RETURN.					

		transport		GAZETTE	
2		Department:		LGKZNG06-2022-MAY	
4		Transport Province of KwaZulu-Natal		REGION: ALL	
1)	Application Nun	nber: APP0139932	2)	Gazette Number: LGKZNG06-2022-MAY	
3)	Applicant: EN M ID NO. 62070657 Association: BA		4)	Applicant Address: PO BOX 59275 MUNSTER 4278	
5)	Existing Licence ID NO. NOT APF	e Holder: NOT APPLICABLE ² LICABLE	6)	Existing Licence Holder Address: NOT APPLICABLE	
7)	Type of applicat	ion: NEW OPERATING LICENCE	8)	Operating Licence Number: NOTAVAILABLE	
9)	Vehicle Type: M		10)	1 X 15 (SEATED) + 0 (STANDING)	
11)	Region: UGU-O				
12.1	PORT EDWARD GCILIMA AND TO STORE D1095 G TO D1092 NKON	DWARDS MARGATE TAXI RANK PROCEED WITH RAVEL XOLO SERVICE GRAVEL ROAD PROCEE	REA, PORT EDWARD I GRAVEL ROAD -PEN ED ALONG TOWARDS KI RANK, TURN RIGHT	/ IZINGOLWENI TAR ROAD, TURN RIGHT PENDUKA TOWARDS NDUKA MANZAMHLOPHE GRAVEL ROAD PROCEED PASS JABULAN S GDILIMA, KWAMKHIZA STORE - DROP OFF AND PICK UP TURN LEI T - OKHUSHWINI GRAVEL ROAD - THOKOTHE ROAD - SERVICE	
12.2	2206EO2206EZ0	0194263 - GCILIMA TO MARGATE GCILIMA TAXI	RANK.		
	BHOKODISA, ST R61 TOWARDS I	OP AT MHLABULUNGILE SCHOOL, THANDOKUI	HLE STORE/SHAKA S	DOL PICK UP DROP OFF MQADI STOPPING ZONE, TURN RIGHT 0203 TORE DROP OFF AND PICK UP, PROCEED ALONG 0203, TURN LEFT ALFORD AVENUE, TURN LEFT IN MARINE DRIVE, TURN INTO EMOYI	
12.3	2206EO2206EZ0	0194265 - 8.GCILIMA ROUTE TO MARGATE.			
	FROM GCILIMA TAXI RANK, GCILIMA ROAD, MARGATE SERVICE TURN LEFT NKAMPINI MBAMBI HIGH SCHOOL PICK UP AND DROP OFF, MQADI STOPPING ZONE TURN RIGHT D203 BHOKODISA, STOP AT MHLABULUNGILE SCHOOL, THANDOKUHLE / SHAKA STORE DROP OFF AND PICK UP, PROCEED ALONG D203, TURN LEFT AT R&1 TOWARDS MARGATE, TURN LEFT AT RAMSGATE TURN OFF, TURN LEFT IN MARINE DRIVE, TURN RIGHT INTO EMOYENI TAXI RANK, AND RETURN OPPOSITE ROUTE BACK.				
12.4	2206EV2206EZ00055166 - GCILIMA TO MARGATE				
	ZONE, TURN RIC D203, TURN LEF	GHT D203 - BHODISA, STOP AT MHLABULUNGIL	E SCHOOL, THANDOI MSGATE TURN OFF,	MBAMBI HIGH SCHOOL PICK UP AND DROP OFF, MQADI STOPPING KUHLE / SHAKA STORE DROP OFF AND PICK UP PROCEED ALONG TURN RIGHT AT ALFORD AVENUE, TURN LEFT IN MARINE DRIVE,	
12.5	2206EV2206EZ0	0194264 - MVUTSHINI TO MARGATE.			
	D1091 AT BANG RIGHT INTO FAS	UNI STORE PICK UP BANGUNI STORE, PROCEE	ED THEN TURN LEFT ROP OFF RAMSGATE	ANKUNTSHANE PICK UP AT MBHELE BUS STOP, TURN RIGHT TO INTO GRAVEL ROAD OATLANDS TOWARDS GAMALAKHE, TURN E TURN LEFT WITH R20 TO MARGATE-PROCEED WITH MARINE	
12.6	2206E22100CY00055167 - GCILIMA TO MARGATE TAXI RANK FROM MARGATE TAXI RANK TURN LEFT IN F61 MARINE DRIVE PROCEED ON THE R61 TOWARDS RAMSGATE, USE OLD RAMSGATE ROAD - ROAD AT SOUTHBROOM, TURN RIGHT INTO BUSHY VALE NO.1 PROCEED ON GRAVEL ROAD COME OUT AT BUSHY VALE NO3 D337 - MARINA BEACH, PICK UP AT GCILIMA PHATHWA HIGH SCHOOL, TURN ON THE RI02MARINA BEACH, PICK AND DROP OFF ZONE AT SOUTHBROOM, TURN LEFT ON THE RI02 TO RAMSGATE, TAKE RAMSGATE TURN OFF ON TOLL ROAD, TURN RIGHT AT ALFORD AVENUE, TURN LEFT IN 61 MARINE DRIVE TURN RIGHT INTO EMOYENI TAXI RANK.				
12.7	2206EZ22067A00	0055168 - MVUSHINI TO MARGATE			
	GRAVEL ROAD - INTO GRAVEL R	OATSLANDS - TOWARDS GAMALAKHE, TURN I OAD, PICK UP AND DROP OFF AT THE STAR PO P - PICK UP AND DROP OFF POINTS, TURN RIC	RIGHT INTO DI 097,TU DINTS RANK, MVUTSH	RINE DRIVE ,TURN RIGHT INTO FASCADALE ROAD TURN RIGHT INT IRN LEFT INTO D1091 AT BUNGANI STORE PROCEED STRAIGHT HINI STOP - OFF AND PICK UP, WILTON ROAD - PROCEED LEFT ST(ROAD GRAVEL ,TURN AROUND AT MANKUTSHANE RANK SAME	
12.8	2206FG21008S1	0055171 - PORT EDWARD TO PORT SHEPSTON	E		
	FROM TAXI RANK TURN RIGHT IN MARINE DRIVE - R61, PROCEED WITH MARINE DRIVE TOWARDS SHELLEY BEACH, MANABA PICK UP ON MARINE DRIVE - GOLDEN MOON, DROP OFF IN MARINE DRIVE - UVONGO BUS STOP UVONGO - MARINE DRIVE PICK UP AND DROP OFF AT ST. MICHAEL-ON- SEA PROCEED MARINE DRIVE R61 TOWARDS SHELLY BEACH, STOP AT ABRIE SPIES MARINE DRIVE AT PICK UP AND DROP OFF ZONE PROCEED WITH MARINE DRIVE, STOP AND PICK UP IN MARINE DRIVE (OLD DRIVE-IN), PROCEED WITH MARINE DRIVE-PICK UP AND DROP OFF AT OLD MCDONALDS FARM, STOP AND DROP OFF AT PORT SHEPSTONE TECHNIKON PROCEED WITH MERINE DRIVE-PICK UP AND DROP OFF AT OLD MCDONALDS STAEL ACROSS NELSON MANDELA DRIVE INTO PORT SHEPSTONE TAXI RANK SAME ROUTE BACK.				
12.9	2206FG22067A0	0194261 - PORT EDWARD TO PORT SHEPSTON	E		
	UP AND DROP C MARINA BEACH AND TURN RIGH WITH MARINE D PROCEED TO SI DROP OFF POR LEFT INTO COR	DIFF AT MUNSTER, PROCEED TO TRAFALGAR P PROCEED TOWARDS SOUTHBROOM BUS STO IT WITH ALFORD TO R620, PROCEED WITH R62 RIVE UVONGO PICK UP AND DROP OFF UVON HELLY BEACH STOP AT ABRI SPIES PICK UP AM T SHEPSTONE TECHNIKON PROCEED WITH R6 NNER ROAD TURN RIGHT IN MC ARTHUR STRE	ICK UP AND DROP OF P PICK UP AND DROP 0 MARINE DRIVE TO I IGO BUS STOP, PROC ND DROP OFF, PROC 1TURN RIGHT AT QU. ET TURN RIGHT IN D	RN LEFT TO B 1 AND PROCEED WITH R61 TOWARDS MUNSTER PICH FF AND PROCEED TOWARDS SAN LAMEER PICK UP AND DROP OF P. PROCEED STRAIGHT WITH R61. TURN LEFT TO ALFORD ROAD MANABA PICK UP AND DROP OFF AT MANABA BUS STOP, PROCEE CEED TO ST MICHAELS PICK UP AND DROP OFF AT ST MICHAELS, EED WITH MARINE DRIVE TOWARDS MC DONALDS FARM STOP AN ARRY ROAD INTERSECTION TURN LEFT IN BAZLEY ROAD TURN DENNIS SHEPSTONE TURN LEFT IN RYDER STREET ACROSS RT EDWARD.(CHANGE OF STARTING POINT) AS PER THE DECISION	

1

transport

Department: Transport **Province of KwaZulu-Natal**

GAZETTE LGKZNG06-2022-MAY

REGION: ALL

12.10 2206FG2206EZ00055162 - MARGATE TO PORT EDWARD

	FROM MARGATE TAXI RANK TURN LEFT TO MARINE DRIVE,PICK UP AT VILLA DEL SOL,TURN RIGHT ALFORD AVENUE1 - TURN LEFT R61 TOLL ROAD,PROCEED WITH TOLL THROUGH SOUTHBHROOM,PICK UP AND DROP OFF SOUTHBROOM,PROCEED ALONG R620 TOWARDS PORT EDWARD,PICK UP AND DROPOFF AT SAN LAMEER,PROCEED ON THE R620 TOWARDS TRAFALGAR,PICK AND DROP OFF AT TRAFALGAR PROCEED ON THE R620 TOWARDS MUNSTER,PICK UP AND DROP OFF AT MUNSTER,PROCEED ON THE R620 PICK UP AND DROP OFF AT IZINGOLWENI TURN OFF,PROCEED R620 TOWARDS PORT EDWARDS SAME ROUTE BACK TO MARGATE.
12.11	2206FG2206FK00055163 - 2. PORT EDWARD /IZINGOLWENI/BRAEMER/MARGATE ROUTE.
	FROM BRAEMAR ROAD, IZINGOLWENI, PORT EDWARD, TURN LEFT INTO BRAEMAR ROAD, PROCEED ALONG BRAEMAR ROAD TOWARDS IZINGOLWENI, TURN RIGHT - GRAVEL ROAD BRAEMAR/ NZIMANDE ROAD, ENKONENI STORE-DROP OFF AND PICK UP, PROCEED ALONG GRAVEL ROAD- ENKOMENI TOWARDS NZIMANDE, PROCEED ALONG PASS ENTABENI SCHOOL, PROCEED SOMBISI STORE, TURN LEFT IB61 TO WOZA PROCEED TO BAMBULA TAXI RANK TONGAAT ROAD TOWARDS PORT EDWARD PROCEED PAST TONGASI SCHOOL, TONGASI TAXI RANK,BALUNA ROA TURN RIGHT TOWARDS PORT EDWARD TAXI RANK SAME ROUTE BACK.
12.12	2206FG2206FQ00055164 - PORT EDWARD TO WOZA FROM PORT EDWARD TAXI RANK TURN RIGHT INTO MAIN ROAD ROBOTS PROCEED R61 TOLL TOWARDS MARGATE, PROCEED R61 PAST PALM BEACH, TURN LEFT TOWARDS IZINGOLWENI, NZIMAKWE ROAD - TAR ROAD PROCEED TO THE OLD MUNSTER ROAD-MUNSTER SHOPPING CENTRE, TURN RIGHT INTO IZINGOLWENI GRAVEL ROAD PASS JERICO STORE, PICK UP AND DROP OFF AT GATE STORE, TONGASI ROAD D097,TURN RIGHT D0861 - WOZA ROAD PROCEED STRAIGHT ALONG WOZA ROAD, TURN LEFT TO PORT EDWARD TAXI RANK.
12.13	2206FG2206LS10055170 - 8. LAMONT ROUTE - MARGATE.
	FROM MANKUTSHANE RANK, TURN RIGHT GRAVEL ROAD D1091, STOP MONDE HIGH SCHOOL PROCEED ALONG D1091 GRAVEL ROAD, DLAMINI STOP PICK AND DROP OFF, MTHOMBOTHI SCHOOL STOPPING ZONE PROCEED ALONG TO LUDIMOLA CLINIC- PICK AND DROP OFF ZONE, LAMONG BIG STOP - STOP OFF AND PICK UP - DIP TANK, TURN OFF TO SERVICE ROAD NOMWEMABALA, TURN RIGHT TOWARDS SUNDUZA ROAD PROCEED STRAIGHT WITH DINGSTONE GRAVEL ROAD, TURN AROUND AT SUNDUZA TAXI RANK USE THE SAME ROUTE BACK TO MARGATE TAXI RANK AND RETURN.
12.14	2206FG220BGG00194259 - PORT EDWARD TO WOZA / NZIMAKWE ROUTE.
	FROM PORT EDWARD TAXI RANK TURN RIGHT INTO MAIN ROAD ROBOT, PROCEED 161 TOLL TOWARDS MARGATE , PROCEED 161 PALM BEACH, TURN LEFT TOWARDS IZINGOLWENI. NZIMAKWE ROADTARR ROAD, PROCEED TO MUNSTER ROAD ?MUNSTER SHOPPING CENTRE, TURN RIGHT INTO IZINGOLWENI GRAVEL ROAD PASS JERICHO STORE PICK UP AND DROP OFF AT GATE STORE, THONGASI ROAD 10 097, TURN RIGHT D0861- WOZA ROAD, PROCEED STRAIGHT ALONG WOZA ROADD, TURN LEFT TO PORT EDWARD TAXI RANK.
12.15	2206FG220BGG00194260 - PORT EDWARD - XOLO/ GCILIMA ROUTE
	FROM PORT EDWARD / XOLO/ GCILIMA ROUTEPORT EDWARD TAXI RANK TOWARDS XOLO ROUTE TRIBAL AREA, PORT EDWARD/ IZINGOLWENI TARR ROAD, TURN RIGHT PENDUKA TOWARDS GCILIMA AND MARGATE TAXI RANK, PROCEED WITH GRAVEL ROAD PENDUKA MANZAMHLOPHE GRAVEL ROAD, PROCEED PASS JABULANI STORE D1095 GRAVEL XOLO SERVICE GRAVEL ROAD, PROCEED ALONG TOWARDS GCILIMA, KWA MKHIZE STORE ? DROP OFF AND PICK UP, TURN LEFT TO D1092 NKOTHANENI, TURN AROUND AT NKOTHANENI/THUTHUKA TAXI RANK, TURN RIGHT OKHUSHWINI GRAVEL ROAD, THOKOTHE ROAD SERVICE DELIHLAZO TAXI RANK, TURN AROUND SAME BACK.
12.16	220BGG2206EZ00194262 - PORT EDWARD TO MARGATE.
	FROM PORT EDWARD TAXI RANK TURN RIGHT TO THE ROBOT, AT THE ROBOT TURN LEFT TO B 1 AND PROCEED WITH R61 TOWARDS MUNSTER PICK UP AND DROP OFF AT MUNSTER, PROCEED TO TRAFALGAR PICK UP AND DROP OFF AND PROCEED TOWARDS SAN LAMEER PICK UP AND DROP OFF MARINA BEACH PROCEED TOWARDS SOUTHBROOM BUS STOP PICK UP AND DROP OFF, PROCEED STRAIGHT WITH R 61, TURN LEFT TO ALFORD ROAD AND TURN RIGHT WITH ALFORD TO R620, PROCEED WITH R620 TO EMOYENI TAXI RANK, SAME ROUTE BACK TO THE RANK.
12.17	220BGG2206FG00194258 - PORT EDWARD / BRAEMAR/IZINGOLWENI/ MARGATE ROUTE
	STARTING POINT – BREAMER ROAD, IZINGOLWENI, PORT EDWARD TURN LEFT INTO BREAMER ROAD. PROCEED ALONG BREAMER ROAD TOWARDS IZINGOLWENI, TURN RIGHT- GRAVEL ROAD BREAMER /NZIMAKWE ROAD, ENKONENI STORE- DROP OFF AND PICK UP, PROCEED ALONG GRAVEL ROAD – ENKONENI TOWARDS NZIMAKWE, PROCEED ALONG, PASS ENTABENI SCHOOL, PROCEED SOMPISI STORE, TURN LEFT B861 TO WOZA, PROCEED TO BHAMBULA TAXI RANK, THONGASI ROAD TOWARDS PORT EDWARD, PROCEED PASS THONGASI SCHOOL, THONGASI TAXI RANK, BALULA ROAD, TURN RIGHT TOWARDS PORT EDWARD TAXI RANK, SAME ROUTINE BACK.
12.18	220BGY2206EZ00194266 - LAMONT ROUTE- MARGATE .
	FROM MANKUNTSHANE RANK, TURN RIGHT GRAVEL ROAD D1091, STOP MLONDE HIGH SCHOOL, PROCEED ALONG D1091 GRAVEL ROAD, DLAMINI STOP PICK UP AND DROP OFF, MTHOMBOTHI SCHOOL STOPPING ZONE, PROCEED ALONG TO LUDIMALA CLINIC PICK UP AND DROP OFF ZONE, LAMONT BIG STOP ? DROP OFF AND PICK UP ? DIP TANK, TURN OFF TO SERVICE ROAD NGWEMABALA, TURN TOWARDS SUNDUZA TAXI RANK. USE THE SAME ROUTE BACK TO MARGATE TAXI RANK AND RETURN.
12.19	KZPRERC2807320 - PORT EDWARD TO WOZA (ALTERNATIVE ROUTE) FROM WOZA NKONENI SPORTS FIELD PROCEED TO WOZA PICK AND DROP OFF KWANDELU, PROCEED TO MSINSINI PICK AND DROP OFF, PROCEED ALONG D0861 TURN LEFT P69 DROP OFF KWAMHAMBULA, TURN RIGHT D1097, PROCEED ALONG PICK AND DROP AT THONGATHI BUS STOP, TURN RIGHT INTO R61, PROCEED TO LEISURE BAY PICK AND DROP, THEN PROCEED TO PORT EDWARD AT THE ROBOT TURN RIGHT TO IZINGOLWENI AND TURN LEFT TO PORT EDWARD TAXI RANK AND RETURN BACK USING THE SAME ROUTE.
12.20	KZPRERC2807369 - PHENDUKA TO MARGATE FROM PHENDUKA PICK AND DROP ESIDODANENI, PROCEED ALONG WITH 1732 PICK AND DROP AT MANZAMHLOPHE MPCC, PROCEED PICK AND DROP AT THOKOTHE, PROCEED PASS OKHUSHWINI, PROCEED PICK AND DROP THOLOTHE, PROCEED PICK AND DROP OF JABULA INN, PROCEED PICK AND DROP TO SOUTHBROOM, TURN LEFT WITH 17620 PICK UP AND DROP OFF AT PISTOL SALOON, PROCEED TO RAMSGATE BUS STOP PICK ANL DROP, TURN RIGHT TO EMOYENI CENTRE TAXI RANK AND RETURN BACK USING THE SAME ROUTE.
12.21	KZPRERC2807418 - BRAEMAR TO MARGATE FROM BRAEMAR STORE TURN RIGHT TO IZINGOLWENI ROAD, TURN LEFT INTO 169 PICK UP AND DROP OFF AT GATE STORE, PROCEED TO MUNSTER ROAD, T JUNCTION TURN LEFT OR RIGHT TO MUNSTER PICK AND DROP AT MUNSTER SHOPPING CENTER, THEN TURN LEFT INTO 161 BOTH JOIN R61, PROCEED PICK AND DROP PASS TRAFALGAR, SAN-LAMEER, PROCEED PICK AND DROP MARINA BEACH, SOUTHBROOM, PROCEED WITH 161 PICK AND DROP, RAMSGATE NORTH OFF RAMP PASS ALFORD ROAD, TURN LEFT INTO 1620 PICK AND DROP AT RAMSGATE NORTH BUS STOP, PROCEED AND TURN RIGHT EMOYENI CENTRE TAXI RANK AND RETURN BACK USING THE SAME ROUTE.
12.22	KZPRERC2807467 - NKONENI TO MARGATE FROM NKONENI OPPOSITE NKONENI SPORT FIELD PROCEED WITH D0861 PICK AND DROP KWANDELU, PROCEED MSINSINI TURN LEFT INTO F69 DROP OFF BHAMBULA TAXI RANK, PROCEED PICK AND DROP AT GATE STORE, PROCEED TO MUNSTER SHOPPING CENTRE, TURN LEFT INTO F81 PROCEED PICK AND DROP TRAFALGAR, PROCEED PICK AND DROP SAN-LAMEER, PROCEED PICK AND DROP MARINA BEACH, PROCEED PICK AND DROP OFF SOUTH BROOM, TURN LEFT R620 PICK AND DROP PISTOL SALOON, THEN PROCEED PICK AND DROP AT RAMSGATE BUS STOP, THEN PROCEED AND TURN RIGHT INTO EMOYENI CENTRE (MARGATE) TAXI RANK AND RETURN BACK USING THE SAME ROUTE.
12.23	KZPRERC2807516 - KWALATSHODA TO MARGATE FROM KWALATSHODA PROCEED WITH LATSHODA TURN LEFT INTO R61 PICK AND DROP MUNSTER, TRAFALGAR, SAN-LAMEER, PICK AND DROP MARINA BEACH, PROCEED PASS SOUTHBROOM, TURN LEFT INTO R620 PICK AND DROP PASS PISTOL SALOON, PROCEED PICK AND DROP PASS RAMSGATE BUS STOP PROCEED AND TURN RIGHT MARGATE/EMOYENI CENTRE TAXI RANK AND RETURN BACK USING THE SAME ROUTE.

CONTINUES ON PAGE 130 OF BOOK 2

Printed by and obtainable from the Government Printer, Bosman Street, Private Bag X85, Pretoria, 0001. Contact Centre Tel: 012-748 6200. eMail: info.egazette@gpw.gov.za Publications: Tel: (012) 748 6053, 748 6061, 748 6065

This gazette is also available free online at www.gpwonline.co.za



KwaZulu-Natal Province KwaZulu-Natal Provinsie

ISIFUNDAZWE SAKWAZULU-NATALI

Provincial Gazette • Provinsiale Koerant • Igazethi Yesifundazwe

(Registered at the post office as a newspaper) • (As 'n nuusblad by die poskantoor geregistreer) (Irejistiwee njengephephandaba eposihhovisi)


Vol: 16

submitted for publication purposes

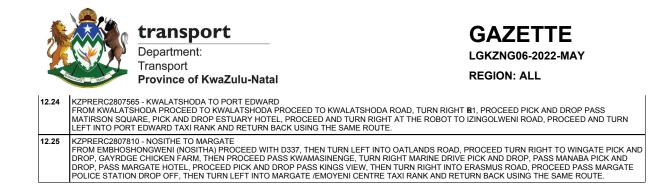
PIETERMARITZBURG 9 JUNE 2022 9 JUNIE 2022

No: 2412

PART 2 OF 2



a



1		transport		GAZETTE		
2		Department:				
1		Transport		LGKZNG06-2022-MAY		
~		Province of KwaZulu-Natal		REGION: ALL		
1)	Application Nun	nber: APP0139947	2)	Gazette Number: LGKZNG06-2022-MAY		
3)		587087 DNDLO & DISTRICT TAXI OWNERS ASSOCIATION	4)	Applicant Address: PO BOX 155 MONDLO KWAZULU- NATAL 3105		
5)	Existing Licence ID NO. NOT APF	e Holder: NOT APPLICABLE PLICABLE	6)	Existing Licence Holder Address: NOT APPLICABLE		
7)		tion: NEW OPERATING LICENCE	8)	Operating Licence Number: LGKZN0803000071		
9)	Vehicle Type: M		10)	1 X 15 (SEATED) + 0 (STANDING)		
11)	Region: ZULULA					
12.1		52189 - CHARTER SERVICE				
12.2		TAXI RANK TO POINT WITHIN THE PROVINCE OF KZN ONLY	. NO PIC	KING UP OR SETTING DOWN OF PASSENGERS EN ROUTE.		
12.2	FROM MONDLO RIGHT TURN TO	2207102207BP10052178 - MONDLO TO DUNDEE FROM MONDLO TAXI RANK, LEFT TO 3RD AVENUE TO GOBINSIMBI, PICKING UP PASSENGERS, JOINING R411 ROAD, PASS POLICE STATION TO GRACE, RIGHT TURN TO P54 TO BLOOD RIVER, TURN LEFT TO R33 TO KINGSLEY, TAYSIDE, PROCEED WITH R33 / R68 TO DUNDEE TAXI RANK AND BACK THE SAME ROUTE WITH PASSENGERS.				
12.3		052177 - MONDLO TO DURBAN				
	STARTING POINT: MONDLO TAXI RANK, RIGHT TO3RD AVENUE, PICKING UP FROM ALL WARDS, JOINING P463, TURN RIGHT TO R34, PASS GLUCKSTADT TO MELMOTH, JOINING P68 TO NDUNDULU TO NKWALINI TO ESHOWE, TO GINGINDLOVU, RIGHT TO DOKODWENI TO N2, MANDINI TO ULTRA CITY STOP FOR REFRESHMENTS, START BACK TO N2, PASS STANGER, LEFT TO BALLITO, RIGHT TO M4, PASS UMHLANGA ROCKS, RIGHT TO ARGYLE, LEFT TO UMNGENI ROAD, OFFLOAD PASSENGERS AT DURBAN STATION, PROCEED AND TURN RIGHT TO BEREA ROAD TO M2, RIGHT OLD MAIN ROAD TO HILL STREET PINETOWN TAXI RANK, AND BACK TO EMONDLO TAXI RANK, THE SAME ROUTE.					
12.4	2207102207J5000	052179 - MONDLO TO VRYHEID				
	STARTING POINT: MONDLO TAXI RANK, TURN RIGHT TO3RD AVENUE, PROCEED TO P463, PICK UP PASSENGERS ON ALL WARDS, TURN LEFT TO R4, TURN RIGHT TO CRESCENT STREET, PASS MPOFINI SECONDARY SCHOOL, PASS VRYHEID STATION, PROCEED TO CHURCH STREET, DELIVERING PASSENGERS TO MASONS STREET, EAST STREET, HIGH STREET, PRESIDENT STREET, LANDROS STREET, DEPUTASIE STREET, WEST STREET, EMS STREET, PARK STREET, EDWARD STREET, BACK TO CHURCH STREET AND CROSS UTRECHT STREET, TURN RIGHT TO SHOPRITE TAXI RANK, SECON ROUTE ENTERING VRYHEID, FROM R34, PASS LAKE SIDE, PROCEEDED TO EAST CROSS SOUTH STREET, UITLANDER, HEREN, AFRIKANER, BOREN, MARKET STREET, LEFT TO VRYHEID HOSPITAL AND PRISON, BACK TO EAST STREET, TURN RIGHT TO HLOBANE STREET, SMALL STREET, LANDROS STREET, LEFT TO VRYHEID HOSPITAL AND PRISON, BACK TO MONDLO ALONG THE SAME ROUTE.					
12.5	2207102202BQ10	052180 - MONDLO TO NEWCASTLE				
	MONDLO TAXI RANK, LEFT TO 3RD AVENUE, RIGHT TO GOBINSIMBI STREET, PASS POLICE STATION, PROCEED TO P 11, RIGHT TO P54, PASS BLOOD RIVER STORE, CROSS R33 TO R34, TURN LEFT TO R37, PASS NINE MILE, LEFT TO N11, TURN TO ALLEN STREET AT THE LAST ROBOT, TURN LEFT AND RIGHT TO NEWCASTLE TAXI RANK AND RETURN WITH PASSENGERS THE SAME ROUTE.					
12.6	220710220710000	52182 - MONDLO TO NCOME PRISON				
	FROM MONDLO TAXI RANK, PICK UP PASSENGERS, TURN RIGHT TO3RD AVENUE, RIGHT TO GOBINSIMBI STREET, PASS MONDLO POLICE STATION TO P258, RIGHT P54, RIGHT TO D1311, OFF LOAD AND LOAD PASSENGERS, BACK TO P54 TO BLOOD RIVER STORE, OFF LOAD AND LOAD PASSENGERS, RIGHT TO R34, JOIN CHURCH STREET, LEFT TO LANDROS STREET, RIGHT TO SHOPRITE TAXI RANK, OFF LOAD PASSENGERS AND LOAD PASSENGERS, RETURN TO MONDLO TAXI RANK, THE SAME ROUTE.					
12.7	2207102207J5000	052184 - MONDLO TO MHLONGO FARM				
		TAXI RANK, PICK UP PASSENGERS, TURN RIGHT TO3RD AV E TO MHLONGO FARM TAXI RANK, OFF LOAD AND LOAD PA		LEFT TO GOBINSIMBI STREET, JOIN 1258, LEFT D1360, LEFT TO RS, RETURN TO MONDLO THE SAME ROUTES.		
12.8	220710220710000	52186 - MONDLO TO MVUNYANE				
				T TO GOBINSIMBI STREET, JOIN 1258, LEFT TO P199, LEFT TO SSENGERS, RETURN TO MONDLO TAXI RANK VIA THE SAME		
12.9	2207102207GY10	052181 - MONDLO TO NQUTU				
	STARTING POINT: MONDLO TAXI RANK, LEFT TO3RD AVENUE TO GOBINSIMBI, PROCEED TO 1258, PASS KWAMANYATHI BOTTLE STORE, PASS NTABABOMVU, TURN LEFT TO 1754, PROCEED TO NQUTU, TURN LEFT TO TAXI RANK, RETURN BACK WITH PASSENGERS THE SAME ROUTE.					

K				0 A 75775			
2		transport		GAZETTE			
2		Department: Transport		LGKZNG06-2022-MAY			
		Province of KwaZulu-Natal		REGION: ALL			
1)	Application Nu	nber: APP0139964	2)	Gazette Number: LGKZNG06-2022-MAY			
3)	Applicant: N SH ID NO. 8611205 Association: KL		4)	Applicant Address: E785 MNGQUPHANE STREET EZAKHENI 3381			
5)	Existing Licenc ID NO. 7810110	e Holder: PG NKOSI 498081	6)	Existing Licence Holder Address: P.O BOX 4721 EZAKHENI 3381			
7)	Type of applica	tion: NORMAL TRANSFER	8)	Operating Licence Number: LGKZN0303001403			
9)	Vehicle Type: M		10)	1 X 15 (SEATED) + 0 (STANDING)			
11) 12.1	Region: UTHUK		ITS WITHIN THE PRO	DVINCE OF KWAZULU-NATAL ONLY. NO PICKING UP OR SETTING			
	DOWN OF PASS	ENGERS EN ROUTE.					
12.2		0051106 - EZAKHENI TO LADYSMITH/EMNAMBITH	-11				
	INBOUND. FROM APPROVED TAXI RANK AT SECTION E SUPERMARKET, CHIEF LUTHULI STREET TURN RIGHT INTO MOSES MABIDA STREET, TURN LEFT INTO P333 ROAD, TURN RIGHT INTO PIETERS ROAD, TURN LEFT TO HELPMEKAAR ROAD, DANSKRAAL LOAD AND OFFLOAD, PROCEED TO HELPMEKAAR ROAD, TURN LEFT INTO NEWCASTLE ROAD AND TURN LEFT INTO THOMPSON ROAD, ILLING ROAD LOAD AND OFFLOAD, TURN RIGHT INTO ALFRED STREET, TURN LEFT INTO CRAWSHAW ROAD INTO LYELL STREET TURN LEFT INTO THOMPSON ROAD, ILLING ROAD LOAD AND OFFLOAD, TURN RIGHT INTO ALFRED STREET, TURN LEFT INTO CRAWSHAW ROAD INTO LYELL STREET TURN LEFT INTO LYELL STREET, ALTERNATIVELY, PROCEED ALONG ALFRED STREI TURN LEFT INTO MURCHISON STREET OFF LOAD ALONG MURCHISON AND TURN LEFT INTO KING STEED AND LEFT INTO LYELL STREET AND TURN RIGHT INTO LYELL STREET TAXI RANK. OUTBOUND.						
	FROM ILLING R	DAD TAXI RANK, TURN RIGHT INTO ALFRED STR D D287 ROAD ALONG D287 OFFLOAD AND LOAD,		NTO NEWCASTLE ROAD N 1, TURN LEFT INTO DRIEFONTEIN ROAD, HT INTO ESIDAKENI BURFORD TAXI RANK.			
12.3							
12.3	INBOUND.	0051107 - EZAKHENI E SECTION TO PIETERS INE	JUSTRIAL AREA.				
	FROM SECTION MADIBA, TURN	E SUPERMARKET, CHIEF LUTHULI STREET TUR RIGHT INTO RHOLIHLANHLA ROAD, ALONG RHO		S MABIDA STREET ALONG MOSES MABIDA STREET, ALONG MOSES ETERS INDUSTRIAL AREA.			
	OR						
		FROM SECTION E SUPERMARKET, CHIEF ALBERT LUTHULI STREET, TURN RIGHT INTO MOSES MADIBA STREET, ALONG MOSES MADIBA STREET, TURI LEFT INTO P333 ROAD, ALONG P333 ROAD, INTO PIETERS INDUSTRIAL AREA.					
12.4	2202DH2202DH	00054941 - QINISA TO LADYSMITH/LYELL STREET	TAXI RANK.				
	ROAD TURN RIG NEWCASTLE N ² INTO ALFRED S STREET TURN I OR FROM ALFRED	GHT INTO PIETERS ROAD ALONG PIETERS ROAD 11 ALONG NEWCASTLE ROAD N11 TURN LEFT INT TREET ALONG ALFRED STREET TURN LEFT INT LEFT INTO LYELL STREET TAXI RANK.) TURN LEFT INTO H TO THOMPSON ROA O CRAWSHAW ROAI ALONG MURCHISON	ICK UP OR OFFLOAD PASSENGERS AND PROCEED ALONG QINISA IELPMEKAAR ROAD ALONG HELPMEKAAR ROAD TURN LEFT INTO D INTO ILLING ROAD OFFLOAD ALONG ILLING ROAD TURN RIGHT O ALONG CRAWSHAW ROAD INTO LYELL STREET ALONG LYELL I STREET TURN LEFT INTO KING STREET,ALONG KING STREET IREET TAXI RANK.			
	OUTBOUND. FROM LYELL ST ALONG CRAWS	REET TAXI RANK TURN LEFT INTO QUEEN STRE HAW ROAD INTO NEWCASTLE ROAD N11 ALONG	EET ALONG QUEEN S NEWCASTLE N11 T	STREET TURN RIGHT INTO LYELL STREET INTO CRAWSHAW ROAD URN RIGHT INTO HELPMEKAAR ROAD ALONG HELPMEKAAR ROAD			
12.5		TO PIETERS ROAD ALONG PIETERS ROAD TURN 00051141 - CONDITIONS/RESTRICTIONS	LEFT INTO QINISA.	ALONG QIIVIDA KUAD INTU QIIVIDA TAXI KANK.			
	PASSENGERS N	AY BE PICKED UP AND/OR SET DOWN ONLY AT	DESIGNATED TAXI	RANK OR TAXI STOP, WHICH SHALL EXCLUDE BUS STOPS.			
		ND TRIP TO DURBAN, NEWCASTLE, DUNDEE, CO IAL OF KLIPRIVER UNTIL REACHING THE DESTIN		I NO PASSENGERS MAY BE PICKED UP ENROUTE FROM LEAVING			
	ON THE RETUR	N TRIP TO KKLIPRIVER, NO PASSENGERS MAY E	BE SET DOWN UNTIL	REACHING THE MAGISTERIAL DISTRICT OF KLIPRIVER.			
		KING ON PRIVATE PROPERTY IS NOT PERMITTE BEFORE ISSUE OPERATING LICENCE.		SSION OF THE LANDLORD, A COPY OF WHICH MUST BE SUPPLIED			
		, THE PICKING UP OR SETTING DOWN OF PASSE		COMMON ROUTE, AS CONTEMPLATED BY SECTION88 (2) (B) OF COUTE IS NOT PERMITTED. A COPY OF SUCH AGREEMENT MUST BE			
		ETHER ON -STREET OR OFF-STREET, ONLY THE VEHICLES MUST HOLD ELSEWHERE AT DESIGN		E ACCOMMODATED IN THE DEMARCATED AREA MAY OCCUPY THE AS.			
	RANK PERMITS TOWNS AND CI		ED IN RESPECT OF	ALL RANKS IN MUNICIPAL ARREARS, IN PARTICULAR MAJOR			
	FAITH AND THA DUE TO IT HAVI	T SUCH ROUTE WILL BE INVALID SHOULD IT TRA	ANSPIRE THAT THE R FALSE INFORMATI	ONDITION THAT IT HAS BEEN APPROVED AND ALLOCATED IN GOOE ROUTE OR PORTION THEREOF WILL, OR HAS CAUSED CONFLICT ON SUPPLIED TO THE BOARD OR AS A RESULT OF AN ERROR. IN OR CORRECTION.			
	THE VEHICLE MUST BE COVERED BY MOTOR VEHICLE INSURANCE AS WELL AS PERSONAL LIABILITY INSURANCE.						

		transport Department: Transport Province of KwaZulu-Natal		GAZETTE LGKZNG06-2022-MAY REGION: ALL
1)	Application Num	iber: APP0139977	2)	Gazette Number: LGKZNG06-2022-MAY
	Applicant: LJ PH ID NO. 79112754 Association: NO	52085	4)	Applicant Address: BOX 65 VRYHEID 3100
	Existing Licence ID NO. NOT APP	e Holder: NOT APPLICABLE LICABLE	6)	Existing Licence Holder Address: NOT APPLICABLE
7)	Type of applicat	ion: NEW OPERATING LICENCE	8)	Operating Licence Number: NOTAVAILABLE
9)	Vehicle Type: MI	NIBUS	10)	1 X 15 (SEATED) + 0 (STANDING)
11)	Region: UTHUK	ELA		
12.1	NO.5254 NEW ST STARTING POIN TO JOIN R34 (ME THEN PICK-UP T NEXT STREET A AND DROP-OFF PROCEED TO HC R34 (MELMOTH I CRECHE, THEN 0 AT THE ROBOT SCHOOL FOR LS	ELMOTH ROAD) PROCEED TO TURN LEFT TO ENTER EMAD HREE CHILDREN FROM HOUSE NO.5434, ON THE SAME R ND AT HOUSE NO5289 PICK-UP ONE CHILD THEN PROCEED ONE CHILD AT HARPO PRIMARY SCHOOL THEN PROCEED JUSE NO.5141 AND PICK-UP ONE CHILD THEN PROCEED TOAD) AND TURN LEFT ON SOUTH STREET, THEN RIGHT (ONE CHILD AT NARDINI CONVENT SCHOOL THEN TURN AF	, TURN LE OSHINI, E DAD, HOU D TO JOIN TO HOUSE O HOUSE ON LANDD ROUND AN ABANGAN T BHEKU2	EFT TO JOIN THE MAIN STREET TURN LEFT AGAIN AND THEN RIGHT HEKUZULU, PROCEED ALONG MAIN STREET AND TURN LEFT AND SE NO.5178 PICK-UP ONE CHILD THEN TURN LEFT TO JOIN THE I THE MAIN ROAD AND TURN TO JOIN R33 ROAD AND TURN RIGHT E NO5255 LAKESIDE PARK AND PICK-UP TWO CHILDREN, THEN NO4932 AND PICK-UP TWO CHILDREN THEN PROCEED TO JOIN ROST STREET AND DROP-OFF FIVE CHILDREN AT CAREBEAR ID PROCEED TO TURN LEFT ON SOUTH STREET, THEN TURN RIGH II STREET, PROCEED TO DROP-OFF FOUR CHILDREN AT INKANYIS(JULU PRIMARY SCHOOL.

	transport Department: Transport Province of KwaZulu-Natal		GAZETTE LGKZNG06-2022-MAY REGION: ALL
1)	Application Number: APP0139980	2)	Gazette Number: LGKZNG06-2022-MAY
3)	Applicant: LP NTOMBELA ID NO. 6703250645085 Association: NOT AVAILABLE	4)	Applicant Address: P.O BOX 1812 EMONDLO 3125
5)	Existing Licence Holder: NOT APPLICABLE ID NO. NOT APPLICABLE	6)	Existing Licence Holder Address: NOT APPLICABLE
7)	Type of application: NEW OPERATING LICENCE	8)	Operating Licence Number: NOTAVAILABLE
9)	Vehicle Type: MINIBUS	10)	1 X 15 (SEATED) + 0 (STANDING)
11)	Region: UTHUKELA		
12.1	KZPRERC2866169 - SCHOLARS AND THEIR PERSONAL EFFECTS: NO 243737 BLOCK C, EMONDLO TO VELANKOSI FULL SERVICE SC I DRIVE FROM HOME HOUSE NO.243737 BLOCK C, EMONDLO GO S NO A516 MNGADI STREET TURN LEFT GO STRAIGHT TO AYANDA S SCHOOL & DROP OFF ALL CHILDREN. AT 13H30PM I USE THE SAME ROUTE TO TAKE CHILDREN BACK TO	STRAIGHT TO ZUL STREET TO PICK-	

		transport Department: Transport Province of KwaZulu-Natal		GAZETTE LGKZNG06-2022-MAY REGION: ALL
1)	Application Num	iber: APP0139986	2)	Gazette Number: LGKZNG06-2022-MAY
3)	Applicant: WMS ID NO. 94081955 Association: NC	43083	4)	Applicant Address: P.O BOX 1302 EMONDLO 3105
5)	Existing Licence ID NO. NOT APP	Holder: NOT APPLICABLE LICABLE	6)	Existing Licence Holder Address: NOT APPLICABLE
7)	Type of applicat	ion: NEW OPERATING LICENCE	8)	Operating Licence Number: NOTAVAILABLE
9)	Vehicle Type: MI	NIBUS	10)	1 X 15 (SEATED) + 0 (STANDING)
11)	Region: UTHUK	ELA		
12.1	NO.D381 EMADR STARTING POIN CHILDREN FROD LEAVING THE DI TURN RIGHT ON ONE CHILD THEI TWO CHILD THEI TWO CHILDREN HEADING TO VR STREET, DROP- TURN LEFT TO J STREET TO DRC VRYHEID PUBLIC	I KADLAMINI, PROCEED THEN TURN RIGHT THEN P RT ROAD, TURN LEFT INTO A SMALL ROAD THEN P TO THE DIRT ROAD THEN PROCEED TO PICK-UP TV N TURN RIGHT HEADING TO BLOCK A THEN PROCE TURN AROUND TURN LEFT ONTO GOBINSINBI STR YHEID, AND PROCEED TO ENTER TOWN USING EAS OFF ONE CHILD AT NARDINI CONVENT SCHOOL, TH OIN REPUBLIEK STREET, THEN DROP-OFF THREE C	TURN RIGHT THE ROCEED TO KW/ ROCEED TO PICK VO CHILDREN FR ED AND TURN LE EET, LEAVING EM ST STREET THEN EN PROCEED AN CHILDREN AT LAY ., THEN PROCEE	EN PROCEED ON THE DIRT ROAD TURN LEFT THEN PICK-UP TWO AMBULI HOME, PICK-UP TWO CHILDREN THEN TURN RIGHT (-UP THREE CHILDREN FROM KWASHOBA THEN TURN AROUND SOM KWANSIBANDE THEN PROCEED TO KWAKHUMATO PICK-UP (FT THEN TURN RIGHT ON SHANDU STREET HOUSE GS PICK-UP (ADDLO, THEN AT THE T-JUNCTION TURN LEFT TO JOIN B4 TURN LEFT ON SOUTH STREET, THEN RIGHT ON TO LANDROST ID THEN TURN LEFT ONTO HLOBANE STREET PROCEED AND THEN YBIRD PRE-PRIMARY SCHOOL THEN PROCEED ON THE SAME D ON THE SAME STREET AND DROP-OFF SEVEN CHILDREN AT XOL AND DROP THEN OFF AT THEIR HOMES.

		transport Department: Transport Province of KwaZulu-Natal		GAZETTE LGKZNG06-2022-MAY REGION: ALL
1)	Application Num	nber: APP0139988	2)	Gazette Number: LGKZNG06-2022-MAY
3)	Applicant: TK ZI ID NO. 74090452 Association: NC	89085	4)	Applicant Address: ESHOBA AREA VRYHEID 3145
5)	Existing Licence ID NO. NOT APP	• Holder: NOT APPLICABLE LICABLE	6)	Existing Licence Holder Address: NOT APPLICABLE
7)	Type of applicat	ion: NEW OPERATING LICENCE	8)	Operating Licence Number: NOTAVAILABLE
9)	Vehicle Type: MI	NIBUS	10)	1 X 13 (SEATED) + 0 (STANDING)
11)	Region: UTHUK	ELA		
12.1	KZPRERC2866071 - SCHOLARS AND THEIR PERSONAL EFFECTS: ESHOBA AREA, VRYHEID TO BESTERSPRUIT SENIOR PRIMARY SCHOOL STARTING POINT: ESHOBA AREA, VRYHEID, KWAZIKALALA, TURN RIGHT AND PICK-UP THREE CHILDREN FROM KWAZULU THEN TURN RIGHT AGAIN AND PICK-UP TWO CHILDREN KWASIBIYA THEN PROCEED AND TURN LEFT AND PICK-UP TWO CHILDREN FROM KWAGARNA THEN PICK-UP FOUR CHILDREN KWAMBATHA AND THEN PROCEED TO TURN LEFT AND PICK-UP THREE CHILDREN KWASHANGE AND ONE CHILD KWAKHUMALO THEN PROCEED TO JOIN R69 ROAD TO VRYHEID AT THE ROBOTS, TURN LEFT TO JOIN STRETCH CRESCENT AND THEN TURN RIGHT TO JOIN HLABANGAN STREET TO DROP-OFF 06 CHILDREN AT BHEKUZULU PRIMARY SCHOOL, THEN DROP-OFF 9 CHILDREN AT BESTERSPRUIT SENIOR PRIMARY SCHOOL IN THE AFTERNOON USE THE SAME ROUTE AS ABOVE TO PICK-UP AND DROP CHILDREN OFF AT THEIR HOMES.			

		transport Department: Transport Province of KwaZulu-Natal		GAZETTE LGKZNG06-2022-MAY REGION: ALL
1)	Application Nur	nber: APP0139989	2)	Gazette Number: LGKZNG06-2022-MAY
3)	Applicant: JN M ID NO. 86103053 Association: NC	305086	4)	Applicant Address: 4368 NEWSTANDS BHEKUZULU VRYHEID 3100
5)	Existing Licence ID NO. NOT APP	e Holder: NOT APPLICABLE PLICABLE	6)	Existing Licence Holder Address: NOT APPLICABLE
7)	Type of applicat	tion: NEW OPERATING LICENCE	8)	Operating Licence Number: NOTAVAILABLE
9)	Vehicle Type: M	INIBUS	10)	1 X 10 (SEATED) + 0 (STANDING)
11)	Region: UTHUK	ELA		
12.1	4368 NEWSTANI STARTING POIN TWO CHILDREN THE NEXT STRE HOUSE NO.5510 CHILD TURN RIC JOIN THE MAIN BHEKUZULU PR LAKESIDE PRIM STREET, DROP- CHILDREN AT V	, THEN PROCEED TO GHETTO, TURN LEFT AND PROCE ET HOUSE NO.5239 AND HOUSE NO.5236 PICK-UP TWO PICK-UP ONE CHILD, PROCEED THEN TURN LEFT AT H SHT, THEN PROCEED TO HOUSE NO5531 PICK-UP ONE ROAD, THEN PROCEED TO NEW LOCATION THEN PROC IMARY SCHOOL, THEN TURN LEFT ON STRETCH CRESC ARY SCHOOL THEN TURN AROUND TURN LEFT JOINING	LEFT AND PR ED TO HOUS O CHILDREN, ¹ HOUSE NO547 CHILD, THEN CEED USING I CENT AND PF 3 R34 TO VRY RKET STREET	ROCEED TO HOUSE NO723 HLABANGANI STREET AND PICK-UP EE NO5327 AND PICK-UP THREE CHILDREN, THEN TURN LEFT TO THEN PROCEED TO TURN LEFT PROCEED ON THE MAIN ROAD TO 73 PICK-UP ONE CHILD AND AT HOUSE NO5475 PICK-UP ONE I PROCEED TO HOUSE NO.5634 PICK-UP ONE CHILD TURN LEFT TO HLABANGANI STREET AND THEN DROP-OFF TWO CHILDREN AT ROCEED TO LAKESIDE PARK, DROP-OFF THREE CHILDREN AT 'HEID, TURN LEFT ON SOUTH STREET, THEN RIGHT ON LANDROST THEN TURN LEFT ON REPUBLIC STREET AND DROP-OFF SIX OFF AT HOME.

		transport Department: Transport Province of KwaZulu-Natal		GAZETTE LGKZNG06-2022-MAY REGION: ALL
1)	Application Num	ber: APP0139992	2)	Gazette Number: LGKZNG06-2022-MAY
3)	Applicant: NB SI ID NO. 67122503 Association: NO	30085	4)	Applicant Address: PO BOX 1635 EMONDLO 3105
5)	Existing Licence ID NO. NOT APP	Holder: NOT APPLICABLE LICABLE	6)	Existing Licence Holder Address: NOT APPLICABLE
7)	Type of applicati	on: NEW OPERATING LICENCE	8)	Operating Licence Number: NOTAVAILABLE
9)	Vehicle Type: MI	NIBUS	10)	1 X 15 (SEATED) + 0 (STANDING)
11)	Region: UTHUKE	ELA		
12.1	KZPRERC2865973 - SCHOLARS AND THEIR PERSONAL EFFECTS: 2226 BLOCK D, EMONDLO TO VELANKOSI FULL SERVICE SCHOOL TAKE 3 CHILDREN AT MY HOME2226 BLOCK D, EMONDLO AND TURN LEFT, GO STRAIGHT AND TAKE2 KWANGCOBO, GO STRAIGHT AND TURN RIG AND TAKE 1 CHILD AT KWAMBATHA AND GO STRAIGHT AND TURN LEFT AND TAKE2 CHILDREN KWAMTSHALI, GO STRAIGHT AND TAKE1 CHILD KWAMKHANAZI AT HOMEBASE TURN RIGHT AND TAKE2 CHILDREN KWANXUMALO AND GO STRAIGHT AND TAKE2 CHILDREN KWAMDLEBE AND TI LEFT AND TAKE2 CHILDREN KWAVILAKAZI AND GO STRAIGHT AT KHETHELO, JOIN NGWANE STREET AND GO STRAIGHT AND TURN LEFT TO MGO STREET AND GO STRAIGHT TO KHETHELIHLE P. SCHOOL, DROP OFF10 CHILDREN AND NEXT TO KHETHELIHLE, DROP-OFF5 CHILDREN AT VELANKOSI FULL SERVICE SCHOOL. IN THE AFTERNOON DRIVE THE SAME ROUTE TO DROP-OFF THE CHILDREN.			

		transport Department: Transport Province of KwaZulu-Natal		GAZETTE LGKZNG06-2022-MAY REGION: ALL
1)	Application Num	ber: APP0139995	2)	Gazette Number: LGKZNG06-2022-MAY
3)	Applicant: TF G/ ID NO. 88070105 Association: NO	68087	4)	Applicant Address: PO BOX 19 EMONDLO 3105
5)	Existing Licence ID NO. NOT APP	Holder: NOT APPLICABLE LICABLE	6)	Existing Licence Holder Address: NOT APPLICABLE
7)	Type of applicat	on: NEW OPERATING LICENCE	8)	Operating Licence Number: NOTAVAILABLE
9)	Vehicle Type: MI	NIBUS	10)	1 X 15 (SEATED) + 0 (STANDING)
11)	Region: UTHUKE	ELA		
12.1	NO.243214 BLOC STARTING POIN GO STRAIGHT TO AND TURN TO PI KWAZWANE GO TO GOBINSIMBI KHETHEILHLE PI	D FACE TO FACE, TURN LEFT AND GO STRAIGHT AND P CK-UP 3 CHILDREN KWAKHUMALO DRIVE STRAIGHT PIC STRAIGHT NEAR THE HOME BASE TO PICK-UP1 CHILD B STREET AND TURN RIGHT TO THE THIRE AVENUE GO S	ICK-UP3 CHI CK-UP 1 CHIL KWAMBATHA TRAIGHT TC 100L THEN I	I THEN TURN LEFT AND PICK-UP2 CHILDREN AT KWADLUDLA AND LDREN KWATHABETHE AND DRIVE TO KWAKHUZWAYO STORE D KWATHEBE AND TURN LEFT TO PICK-UP2 CHILDREN THE PICK-UP2 CHILDREN KWAHLATSHWAYO, DRIVE STRAIGHT KHETHELIHLE PRIMARY SCHOOI AND DROP-OF® CHILDREN AT DROP-OFF7 CHILDREN AT VELANKOSI PRIMARY SCHOOL.

		transport		GAZETTE			
2		Department:		LGKZNG06-2022-MAY			
		Transport		REGION: ALL			
	ALL STATICTURE SUCH	Province of KwaZulu-Natal		REGION: ALL			
1)	Application Nur	nber: APP0140041	2)	Gazette Number: LGKZNG06-2022-MAY			
3)	Applicant: MF D ID NO. 44102502 Association: M		4)	Applicant Address: P.O BOX10975 UMZINTO 4200			
5)	Existing Licenc ID NO. NOT APP	e Holder: NOT APPLICABLE PLICABLE	6)	Existing Licence Holder Address: NOT APPLICABLE			
7)		tion: NEW OPERATING LICENCE	8)	Operating Licence Number: NOTAVAILABLE			
9)	Vehicle Type: M		10)	1 X 13 (SEATED) + 0 (STANDING)			
11)	Region: UGU-O						
12.1		0049099 - MTWALUME TO DURBAN METRO					
	MOORE ROAD (G THE N2, INTO M4 (ALBERT LUTHULI FREEWAY), LEFT INTO IND PROCEED TO AN APPROVED TAXI RANK AT THE CORNER OF			
	STREET, RIGHT			NGATE ROAD, LEFT INTO WARWICK AVENUE, RIGHT INTO ALICE UTHULI FREEWAY) ALONG THE M4, INTO THE M2 AND PROCEED AS			
12.2	22064C2100HE0	0049100 - MTWALUME TO PORT SHEPSTONE					
	RANK (DROP AN), TURN F	HEPSTONE AND HIBBERDENE) LEFT INTO HIBBERDENE SPAR TAXI IGHT INTO BAISLY STREET, RIGHT INTO CONNOR STREET, LEFT SHEPSTONE TAXI RANK.			
	ALONG MAIN RO	OAD, RIGHT INTO ANGLICAN CHURCH ROAD, LEFT INTO NE	LSON MA	NDELA AVENUE, RIGHT INTO PORT SHEPSTONE TAXI RANK.			
	OR ALONG MARBUR	RGH ROAD INTO INDUSTRIAL AREA, DROP AND PICK AND F	RETURN I	NTO PORT SHEPSTONE TAXI RANK ALONG THE SAME ROUTE.			
				EN STREET LEFT INTO DURBAN OLD MAIN ROAD TO HIBBERDENE AT TURTON INTO MTWALUME TAXI RANK.			
	LEFT INTO ISIPO	OFU ROAD TO MABHELENI SHAYA MOYA TAXI RANK, DROP	AND PIC	K UP, AND RETURN TO MTWALUME TAXI RANK.			
		NTO CONNOR STREET ALONG RIGHT INTO REYNOLD STRE		GHT INTO PORT SHEPSTONE OLD MAIN ROAD, RIGHT INTO BAISLY PORT SHEPSTONE TAXI RANK AND RETURN ALONG SAME ROUTE			
12.3	22064C22063U0	22064C22063U00047688 - 1.7 FROM MTWALUME TAXI RANK TO UMZUMBE					
	STORE PICK AN AUTHORITY TO	ID DROP BACK TO MORRISONS CLINIC TAXI RANK D949 LEF		T TURN MSWILILI D946, ALONG RETURN FROM KWAHLONGWA NTO ETSHENI D950 PICK AND DROP ALONG KWAHLONGWA TRIBAL			
		ONGWA TRIBAL AUTHORITY ROAD RIGHT TURN INTO PORT O CONNOR STREET ALONG RIGHT TURN TO REYNOLD STR		ONE OLD MAIN ROAD RIGHT TURN INTO BAISLY STREET ALONG NG LEFT TURN TO PORT SHEPSTONE TAXI RANK.			
	RETURN JOURN	NEY ROUTES AS ABOVE. ALL LOCAL ROUTES DROP AND PICK I	UPS.				
12.4	22064C22063V0	0047687 - MTWALUME TO HIBBERDENE					
	INTO N2 FREEW	AY ALONG LEFT TURN INTO HIBBERDENE SPAR TAXI RANI		AIN ROAD, RIGHT TURN INTO MTWALUME STATION 79 RIGHT TURN			
12.5		0049101 - MTWALUME TO UMZINTO					
	INTO IFAFA BEA		EWAY, AL	T INTO MTWALUME STATION, NO79, LEFT INTO N2 FREEWAY, LEFT ONG №, LEFT INTO PARK RYNIE AND PROCEED TO UMZINTO			
	UMZINTO MAIN OR	ROAD AND PROCEED RIGHT INTO UMZINTO TAXI RANK.	- ,	EFT INTO ESPERANZA MAIN ROAD TO UMZINTO, RIGHT INTO			
	PROCEED ALON	NG THE SAME ROUTE TO UMZINTO.	H HOSPI	FAL, RIGHT TURN INTO SCOTTBURGH TAXI RANK, DROP OFF, AND			
	INTO N2 FREEW	DAD, R104 FROM UMZINTO, LEFT INTO PARK RYNIE ROAD F		TO N2 FREEWAY, LEFT INTO IFAFA BEACH, 184 DROP AND RETURN IDE OF MTWALUME 179 LEFT INTO PORT SHESPTONE OLD MAIN			
		TAXI RANK ALONG MAIN ROAD RIGHT TURN INTO HIBBER	DENE OL	D MAIN RIGHT INTO MTWALUME TAXI RANK.			

		transport Department: Transport Province of KwaZulu-Natal		GAZETTE LGKZNG06-2022-MAY REGION: ALL
12.6	2206LS22066V10	0047685 - MTWALUME TO UMZINTO		
	IFAFA BEACH NO		EWAY ALONG LEFT TURN INTO PARK RYNIE	LEFT TURN INTO N2 FREEWAY LEFT TURN INTO E UMZINTO104 ALONG WEST OF PARK RYNIE TO
	-OR-			
	RIGHT INTO UM SCOTTBURGH H	ZINTO MAIN ROAD ALONG RIGHT TURN IN	TO UMZINTO TAXI RANK OR RIGHT TURN IN H HOSPITAL RIGHT TURN INTO SCOTTBURG	ESPERANZA MAIN ROAD TO UMZINTO ALONG NTO PARK RYNIE OLD MAIN ROAD ALONG GH TAXI RANK DROP OFF OR ALONG PENNINGTON
	BACK INTO N2 F	DAD UMZINTO LEFT TURN INTO PARK RYN		LONG LEFT TURN INTO IFAFA BEACH84 DROP I INTO PORT SHEPSTONE OLD MAIN ROAD ALONG
	-OR-			
	RETURN FROM RANK.	UMZINTO TAXI RANK ALONG MAIN ROAD	RIGHT TURN INTO HIBBERDENE OLD MAIN F	ROAD ALONG RIGHT TURNS MTWALUME TAXI
12.7	2206LS22067A10	0047684 - MTWALUME TO PORT SHEPSTO	NE	
	DROP AND PICK	UP THEN TURN LEFT INTO PORT SHEPS	FONE OLD MAIN ROAD ALONG RIGHT TURN	RN LEFT INTO HIBBERDENE SPAR TAXI RANK INTO BAISLY STREET RIGHT TURN INTO CONNOR ENUE ALONG RIGHT TURN INTO PORT SHEPSTONI
	-OR-			
			URCH ROAD ALONG LEFT TURN INTO NELS DAD INTO FACTORIES DROP AND PICK BACK	SON MANDELA AVENUE ALONG RIGHT TURN INTO K INTO PORT SHEPSTONETAXI RANK.
12.8	2206P32206P300	0049198 - CHARTER SERVICE.		
	FROM MTWALUI ROUTE.	ME TAXI ASSOSIATION TO POINT WITHIN	THE PROVINCE OF KZN ONLY,NO PICKING U	JP OR SETTING DOWN OF PASSENGERS AT EN

	transport Department: Transport Province of KwaZulu-Natal		GAZETTE LGKZNG06-2022-MAY REGION: ALL		
1)	Application Number: APP0140042	2)	Gazette Number: LGKZNG06-2022-MAY		
3)	Applicant: PMZ MAPHUMULO ID NO. 6107240521085 Association: AMANZIMTOTI TAXI OWNERS ASSOCIATION	4)	Applicant Address: 2839 IKHABE ROAD ILLOVO AMANZIMTOTI 4126		
5)	Existing Licence Holder: TI MAPHUMULO ID NO. 3205195171089	6)	Existing Licence Holder Address: P.O BOX 372 AMANZIMTOTI, DURBAN KWAZULU-NATAL		
			4125		
7)	Type of application: RENEWAL AND DECEASED TRANSFER	8)	Operating Licence Number: LGKZN1103000401		
))	Vehicle Type: MINIBUS	10)	1 X 15 (SEATED) + 0 (STANDING)		
11)	Region: NINGIZMU 1				
12.1	2206QO2206QO00054589 - AMANZIMTOTI TO MATASHINI FROM APPROVED TAXI RANK IN AMANZIMTOTI INTO KINGSWAY ROAD, INTO ROCKVIEW ROAD, INTO SEADOONE KINGSWAY, INTO 0058, PASS BHEKULUWANDLE SCHOOL, INTO ZAMA ROAD, INTO D1058 BHEKULWANDLE TO AN APPROVED TAXI RANK IN MATASHINI.				
12.2	2206QO2206QO00054588 - AMAZIMTOTI TO KWAHLONGWA FROM AMANZIMTOTI TAXI RANK, INTO FYNN ROAD PASS UMDONI STORE, INTO NZAMA ROAD, PASS MTHIYANE, INTO 1037 AND PROCEED TO KWAHLONGWA TAXI RANK AND RETURN.				

		transport		GAZETTE	
Q		Department:		LGKZNG06-2022-MAY	
4		Transport Province of KwaZulu-Natal		REGION: ALL	
1)	Application Nun	nber: APP0140065	2)	Gazette Number: LGKZNG06-2022-MAY	
- /	Applicant: ZD M ID NO. 69100556 Association: BA		4)	Applicant Address: P.O BOX129 MARGATE 4275	
	Existing Licence ID NO. 64022704	e Holder: CB MTHEMBU ¥20088	6)	Existing Licence Holder Address: P.O BOX 16635 GAMALAKHE 4249	
7)	Type of applicat	ion: NORMAL TRANSFER	8)	Operating Licence Number: LGKZN1003001025	
9)	Vehicle Type: MI	INIBUS	10)	1 X 15 (SEATED) + 0 (STANDING)	
11)	Region: UGU-OG	GWINI			
12.1	2206FG2206EZ00	0055162 - MARGATE TO PORT EDWARD			
	ROAD, PROCEED EDWARD, PICK U THE R620 TOWA) WITH TOLL THROUGH SOUTHBHROOM,PICK UP AND DRC JP AND DROPOFF AT SAN LAMEER,PROCEED ON THE R 620	P OFF S TOWARI	OL, TURN RIGHT ALFORD AVENU®1 - TURN LEFT R61 TOLL DUTHBROOM, PROCEED ALONG R620 TOWARDS PORT DS TRAFALGAR, PICK AND DROP OFF AT TRAFALGAR PROCEED ON N THE R620 PICK UP AND DROP OFF AT IZINGOLWENI TURN	
12.2	2206FG2206FK0	0055163 - 2. PORT EDWARD /IZINGOLWENI/BRAEMER/MARC	GATE RO	JTE.	
	IZINGOLWENI, T ROAD- ENKOME PROCEED TO BA	NI TOWARDS NZIMANDE, PROCEED ALONG PASS ENTABE	ENKONE	NI STORE-DROP OFF AND PICK UP, PROCEED ALONG GRAVEL	
12.3	2206E02206EZ00055165 - 4 PORT EDWARD / XOLO / GCILIMA ROUTE PORT EDWARD TAXI RANK TOWARDS XOLO ROUTE TRIBAL AREA, PORT EDWARD / IZINGOLWENI TAR ROAD, TURN RIGHT PENDUKA TOWARDS GCILIMA AND TOWARDS MARGATE TAXI RANK PROCEED WITH GRAVEL ROAD -PENDUKA MANZAMHLOPHE GRAVEL ROAD PROCEED PASS JABULANI STORE D1095 GRAVEL XOLO SERVICE GRAVEL ROAD PROCEED ALONG TOWARDS GDILIMA, KWAMKHIZA STORE - DROP OFF AND PICK UP TURN LEF TO D1092 NKONENI, TURN AROUND AT NKONENI / TUTUKA TAXI RANK, TURN RIGHT - OKHUSHWINI GRAVEL ROAD - THOKOTHE ROAD - SERVICE ROAD, DELIHLAZO TAXI RANK, TURN AROUND SAME ROUTE BACK.				
12.4	2206EV2206EZ00	0055166 - GCILIMA TO MARGATE			
	ZONE, TURN RIG D203, TURN LEF	GHT D203 - BHODISA, STOP AT MHLABULUNGILE SCHOOL,	THANDOI RN OFF,	MBAMBI HIGH SCHOOL PICK UP AND DROP OFF, MQADI STOPPING (UHLE / SHAKA STORE DROP OFF AND PICK UP PROCEED ALONG TURN RIGHT AT ALFORD AVENUE, TURN LEFT IN MARINE DRIVE,	
12.5	2206EZ2100CY00055167 - GCILIMA TO MARGATE TAXI RANK FROM MARGATE TAXI RANK TURN LEFT IN R61 MARINE DRIVE PROCEED ON THE R61 TOWARDS RAMSGATE, USE OLD RAMSGATE ROAD - ROAD AT SOUTHBROOM, TURN RIGHT INTO BUSHY VALE NO1 PROCEED ON GRAVEL ROAD COME OUT AT BUSHY VALE NO3 D337 - MARINA BEACH, PICK UP AT GCILIMA PHATHWA HIGH SCHOOL, TURN ON THE R102MARINA BEACH, PICK AND DROP OFF ZONE AT SOUTHBROOM, TURN LEFT ON THE R102 TO RAMSGATE, TAKE RAMSGATE TURN OFF ON TOLL ROAD, TURN RIGHT AT ALFORD AVENUE, TURN LEFT IN R61 MARINE DRIVE TURN RIGHT INTO EMOYENI TAXI RANK.				
12.6	2206EZ22067A00	0055168 - MVUSHINI TO MARGATE			
	MVUSHINI ROUTE TURN LEFT INTO MARINE DRIVE, PROCEED STRAIGHT INTO MARINE DRIVE, TURN RIGHT INTO FASCADALE ROAD TURN RIGHT INTO GRAVEL ROAD - OATSLANDS - TOWARDS GAMALAKHE, TURN RIGHT INTO DI097,TURN LEFT INTO D1091 AT BUNGANI STORE PROCEED STRAIGHT INTO GRAVEL ROAD, PICK UP AND DROP OFF AT THE STAR POINTS RANK, MVUTSHINI STOP - OFF AND PICK UP, WILTON ROAD - PROCEED LEFT STC AT MBHELE STOP - PICK UP AND DROP OFF POINTS, TURN RIGHT MANKUTSHANE ROAD GRAVEL, TURN AROUND AT MANKUTSHANE RANK SAME ROUTE BACK TO MARGATE.				
12.7	2206FG21008S10	0055171 - PORT EDWARD TO PORT SHEPSTONE			
	FROM TAXI RANK TURN RIGHT IN MARINE DRIVE - R61, PROCEED WITH MARINE DRIVE TOWARDS SHELLEY BEACH, MANABA PICK UP ON MARINE DRIVE - GOLDEN MOON, DROP OFF IN MARINE DRIVE - UVONGO BUS STOP UVONGO - MARINE DRIVE PICK UP AND DROP OFF AT ST. MICHAEL-ON- SEA PROCEED MARINE DRIVE R61 TOWARDS SHELLY BEACH, STOP AT ABRIE SPIES MARINE DRIVE PICK UP AND DROP OFF AT ST. MICHAEL-ON- MARINE DRIVE, STOP AND PICK UP IN MARINE DRIVE (OLD DRIVE-IN), PROCEED WITH MARINE DRIVE-PICK UP AND DROP OFF AT OLD MCDONALDS FARM, STOP AND DROP OFF AT PORT SHEPSTONE TECHNIKON PROCEED WITH THE R61 - TURN RIGHT AT QUARRY ROAD INTERSECTION, TURN LEFF IN BAZELY ROAD, TURN LEFT IN CONNER STREET, TURN RIGHT IN MCARTHUR STREET, TURN RIGHT IN DENNIS SHEPSTONE, TURN LEFF IN RYDER STREET ACROSS NELSON MANDELA DRIVE INTO PORT SHEPSTONE TAXI RANK SAME ROUTE BACK.				
12.8	2206FG2206LS10	0055170 - 8. LAMONT ROUTE - MARGATE.			
	FROM MANKUTSHANE RANK, TURN RIGHT GRAVEL ROAD D1091, STOP MONDE HIGH SCHOOL PROCEED ALONG D1091 GRAVEL ROAD, DLAMINI STOP PICK AND DROP OFF, MTHOMBOTHI SCHOOL STOPPING ZONE PROCEED ALONG TO LUDIMOLA CLINIC- PICK AND DROP OFF ZONE, LAMONG BIG STOP - STOP OFF AND PICK UP - DIP TANK, TURN OFF TO SERVICE ROAD NOMWEMABALA, TURN RIGHT TOWARDS SUNDUZA ROAD PROCEED STRAIGHT WITH DINGSTONE GRAVEL ROAD, TURN AROUND AT SUNDUZA TAXI RANK USE THE SAME ROUTE BACK TO MARGATE TAXI RANK AND RETURN.				

		transport Department: Transport Province of KwaZulu-Natal		GAZETTE LGKZNG06-2022-MAY REGION: ALL	
1)	Application Nur	nber: APP0140069	2)	Gazette Number: LGKZNG06-2022-MAY	
3)	Applicant: JV G ID NO. 59051006 Association: NT		4)	Applicant Address: 147 AVOCA HILLS DRIVE AVOCA HILLS DURBAN NORTH 4051	
5)	Existing Licence ID NO. 55052454	e Holder: VL GUMEDE 185084	6)	Existing Licence Holder Address: 147 AVOCA HILLS DRIVE DURBAN KWA ZULU NATAL 4051	
7)	Type of applicat	ion: DECEASED TRANSFER	8)	Operating Licence Number: LGKZN1403001440	
9)	Vehicle Type: M	NIBUS	10)	1 X 14 (SEATED) + 0 (STANDING)	
11)	Region: GREAT	ER NORTH			
12.1	2206MY2206SA0	0049298 - NTUZUMA TO PHOENIX (UMHLANGA	A)		
	WITHIN NTUZUI HIGHWAY RIGH RIGHT INTO LIG AND PROCEED	/ΙΑ TOWNSHIP ALONG ITHENDELE DRIVE LÉF Γ ΙΝΤΟ ΙΝΤΟ Μ41 LEFT ΙΝΤΟ UMHLANGA ROCK ΗΤ HOUSE ROAD LEFT ΙΝΤΟ ΑΝ ΟΝ RAMP ΤΟ	T INTO NTUZUMA ACCI S DRIVE INTO LIGHTH THE M4 RIGHT INTO AF	OPPING CENTRE ALONG ANY OF THE INNER CIRCLE ROUTESI TO 4 ESS ROAD INTO INDUSTRIAL PARK ROAD LEFT INTO PHOENIX OUSE ROAD LEFT INTO TANAGER WAY RIGHT INTO LAGOON DRIVE RGYLE ROAD LEFT INTO UMGENI ROAD LEFT INTO UMGENI ROAD TIVE ROUTE ALONG THE M25 LEFT INTO THE N2 RIGHT INTO THE	
12.2	2206S92206MY0	0049300 - KWAMASHU TO NTUZUMA			
	THE INNER CIRC 6.1.1 ALTERNAT FROM KWAMAS DRIVE, RIGHT IN INNER CIRCLE F	CLE ROUTES WITHIN NTUZUMA AND TO THË F IVE ROUTE HU MAIN TAXI RANK ON MALANDELA ROAD, IN ITO IBHUCU DRIVE, RIGHT INTO UMBHALANE, ROUTES WITHIN NTUZUMA TAKE-OUT AND TO	RANK ON ITHENDELE D NTO BHEJANE ROAD, L RIGHT INTO IHOBHE A	EFT INTO NYALA ROAD, INTO UNDIYAZANA GROVE, INTO INGCEBO VENUE, LEFT INTO ITHENDELE DRIVE AND PROCEED TO THE	
	FROM BESTER'S ROUTE(S) 1 TO 6.3. KWAMASHU FROM KWAMAS ROAD, RIGHT IN	4 ABOVE, AND TO THE END POINT ON ITHEND CROSSROADS TO NTUZUMA HU CROSSROADS TAXI RANK, LEFT INTO MAL	ELE DRIVE AND BHEKI ANDELA ROAD, LEFT I	NDELE DRIVE AND PROCEED TO ANY OF THE INNER CIRCLE JZULU DRIVE TAXI RANK. NTO KWAMASHU HIGHWAY (N25), LEFT INTO NTUZUMA ACCESS E ROUTE(S)1 TO 4 ABOVE, UNTIL THE END POINT ON ITHENDELE	
12.3	FROM ITHENDE RIGHT INTO KW	AMASHU HIGHWAY (M25) INTO NORTH COAST	ROAD INTO UMGENI F	S ANY OF ROUTES (S)1 TO 4 ABOVE INTO NTUZUMA ACESS ROAD ROAD (PROCEED TO SOLDIER'S WAY AND TO SOLDIER'S WAY TAXI TENARY ROAD AND PROCEED TO CENTENARY ROAD TAXI RANK.	
	ROUTES 1 TO 4	LE DRIVE TAXI RANK NEAR KWANOZAZA SHO ABOVE INTO KWAMASHU HIGHWAY(M25) RIGH ROAD AND PROCEED TO THE END POINTS AS	IT INTO THE N2 LEFT I	ANY OF THE INNER CIRCLE ROUTES WITHIN NTUZUMA AS PER NTO INANDA ROAD (M21) INTO SEA COW LAKE ROAD RIGHT INTO	
	FROM THE STATING POINT IN 1.1 ABOVE INTO KWAMASHU HIGHWAY (M25 RIGHT INTO THE N2 LEFT INTO INANDA ROAD (M21) OFF RAMP LEFT INTO UMGENI ROAD (M19) ALONG UMGENI ROAD AND PROCEED TO THE END POINTS AS IN 1.1				
	DUTCH ROAD (L			THE № ALONG THE № LEFT INTO THE № ALONG THE № INTO OLD TAXI RANK OR INTO ALICE STREET RIGHT INTO SOLDIER'S WAY	
	RIGHT INTO BRI SOLDIER'S WAY	CKHILL ROAD INTO POINT ROAD RIGHT INTO	BAY TERRACE RIGHT	ORTH COAST ROAD INTO UMGENI ROAD LEFT INTO ARGYLE ROAD NTO STANGER STREET LEFT INTO ORDNANCE ROAD LEFT INTO EED TO SODLIER'S WAY TAXI RANK OR INTO LEOPOLD STREET NARY ROAD TAXI RANK.	
12.4	2206MY2206RK0	0049296 - NTUZUMA TO PINETOWN			
	NTUZUMA TOWI N2 ALONG THE	SHIP ALONG ITHENDELE DRIVE LEFT INTO N	TUZUMA ACCEDD ROA RIGHT INTO UMGENI F	CENTRE ALONG ANY OF THE INNER CIRCLE ROUTES1 TO 4 WITHIN ND RIGHT INTO KWAMASHU HIGHWAY (N25) TURN RIGHT INTO THE COAD (M19) INTO ST JOHNS AVENUE RIGHT INTO OLD MAIN ROAD POINT ON HILL STREET.	
	FROM THE STAN	ROAD RIGHT INTO MOODIE STREET RIGHT IN	TO HILL STREET AND	TINTO THE N2 ALONG THE N2 INTO THE N3 INTO THE M13 RIGHT PROCEED TO THE END POINT ON HILL STREET.	
	VOLEK ROAD LE ESCOM ROAD R LEFT INTO MAL INTO HILL STRE	FT INTO SHEPSTONE ROAD LEFT INTO REGE IGHT INTO OLD MAIN ROAD RIGHT INTO TRAF SOLM ROAD LEFT INTO ALBERT ROAD LEFT IN ET AND PROCEED TO THE TAXI RANK ON HIL	INT STREET RIGHT INT FORD ROAD LEFT INT NTO ALEXANDER ROAD	INTO UMGENI ROAD (M9) ALONG THE M19 RIGHT INTO OTTO O CHELSEA AVENUE LEFT INTO CHELSEA AVENUE LEFT INTO O HILLCLIMB ROAD LEFT INTO KYALAMI ROAD INTO CIRCUIT ROAD D LEFT INTO OLD MAIN ROAD RIGHT INTO MOODIE STREET RIGHT	
12.5	2206MY2206U20	0049297 - NTUZUMA TO VERULAM			
	WITHIN NTUZUN LEFT INTO R102 APPROVED TAX	IA TOWNSHIP ALONG ITHENDELE DRIVE LEFT PASS WHITE HOUSE SHOPPING CENTRE AL I RANK ON IRELAND STREET.	INTO NTUZUMA ACCE	OPPING CENTRE ALONG ANY OF THE INNER CIRCLE ROUTES ISS ROAD RIGHT INTO KWAMASHU HIGHWAY (M25) ALONG THE M25 WICK STREET LEFT INTO IRELAND STREET AND PROCEED TO AN	
			DAD INTO INDUSTRIAL	PARK ROAD LEFT INTO PHOENIX HIGHWAY LEFT INTO R02 AND	
	RESTRICTION: NO PICKING UP OF PASSENGERS ON PHOENIX HIGHWAY.				

		transport Department: Transport Province of KwaZulu-Nata	GAZETTE LGKZNG06-2022-MAY REGION: ALL
12.6	21004R2206MY0	0049299 - DURBAN TO NTUZUMA	
	HIGHWAY (M25)		STREET INTO ALBERT STREET INTO UMGENI ROAD INTO NORTH COAST ROAD INTO KWAMASHU ALONG NTUZUMA ACCESS ROAD RIGHT INTO ITHENDELE DRIVE AND PROCEED TO NTUZUMA UZUMA.
			RKET ROAD LEFT INTO ALICE STREET LEFT INTO ALBERT STREET INTO UMGENI ROAD INTO 5) AND PROCEED TO THE END POINT ALONG ROUTES IN5.1 ABOVE.
	TAXI RANK RIGH	IT INTO MARKET ROAD RIGHT INTO LI	STREET LEFT INTO LEOPOLD STREET INTO CANONGATE ROAD OR FROM CENTENARY ROAD EOPOLD STREET INTO CANONGATE ROAD INTO THE WESTERN FREEWAY (1%) INTO THE N2 LEFT THE END POINT ALONG ROUTES IN5.1 ABOVE.
12.7	2206MY220B8S0	0201401 - NTUZUMA TO BRIDGE CITY	
			TAXI RANK NEAR ENGINE GARAGE ALONG NTUZUMA INNER CIRCLE AND NTUZUMA ACCESS SS TO BRIDGE CITY BOULEYARD TURN RIGHT TO IQOLA ROAD STRAIGHT UP TO BRIDGE CITY
	IMVUMI CRESCE	NT TURN RIGHT AT THE ROBOT TO B	URN LEFT UFUDU,TURN RIGHT TO NOGWAJA STREET TURN LEFT IBULULU AVENUE TURN RIGHT HEJANE STREET , TURN RIGHT INGWE LANE, TURN RIGHT INGWE LANE, TURN RIGHT IMBABALA IDGE CITY PARKING TURN RIGHT INKUNZANA ROAD TURN RIGHT INDLANZI LANE PICK AND

		transport Department: Transport Province of KwaZulu-Natal		GAZETTE LGKZNG06-2022-MAY REGION: ALL
1)	Application Nun	nber: APP0140070	2)	Gazette Number: LGKZNG06-2022-MAY
3)	Applicant: JV GI ID NO. 59051006 Association: AV		4)	Applicant Address: 147 AVOCA HILLS DRIVE AVOCA HILLS DURBAN NORTH 4051
5)	Existing Licence ID NO. 55052454	e Holder: VL GUMEDE 85084	6)	Existing Licence Holder Address: 147 AVOCA HILLS DRIVE DURBAN KWA ZULU NATAL 4051
7)	Type of applicat	ion: DECEASED TRANSFER	8)	Operating Licence Number: LGKZN1403000546
9)	Vehicle Type: M		10)	1 X 15 (SEATED) + 0 (STANDING)
11)	Region: GREAT	ER NORTH		
12.1	2206LS2206LS00	0054138 - AVOCA HILLS TO PHOENIX		
				CA HILLS DRIVE, TURN RIGHT TO 877 BECOMING R102, TURN LEFT STREET, AND PROCEED TO THE PHOENIX TAXI RANK AND RETURN.
12.2	2206LS2206LS00	0054140 - AVOCA HILLS TO POINT ROAD		
	TURN RIGHT TO	NORTH COAST ROAD, JOIN UMGENI ROAD TURN LEFT T	O ARGYLE	JRN AROUND QUARRY HEIGHTS TURN RIGHT TO QUEEN NANDI DR. ROAD TURN RIGHT TO BRICKHILL ROAD JOIN POINT ROAD TURN LEFT INTO GREY STREET AND PROCEED TO THE RANK AND
12.3	2206LS2206LS00	0054141 - AVOCA HILLS - CITY MARKET VIA DUFFS ROAD/0	QUARRY H	EIGHT.
	FROM AVOCA HILLS DR LEFT QUEEN NANDI DRIVE RIGHT QUARRY HEIGHTS DR TURN AROUND ON QUARRY HEIGHTS DRIVE TURN RIGHT TO QUEEN NANDI DR. TURN RIGHT TO NORTH COAST ROAD, JOIN UMGENI ROAD JOIN SOLDIERS WAY, RIGHT INTO QUEEN STREET INTO ALBERT STREET, RIGHT INTO VICTORIA STREET, LEFT INTO FIELD STREET, INTO ALBERT STREET, LEFT INTO CARLISE STREET, LEFT INTO GREY STREET AND PROCEED TO THE RANK AND RETURN.			
12.4	2206LS2206LS00	0054142 - AVOCA HILLS TO CITY MARKET VIA DUFFS / QUA	ARRY ROA	D
	TURN RIGHT P5		T ROAD JC	OR IIN UMGENI ROAD JOIN SOLDIERS WAY TURN RIGHT TO LEOPOLD STREET, RIGHT INTO GREY STREET AND PROCEED TO THE TAXI
	RETURN ROUTE FROM GREY ST	: REET TAXI RANK INTO LEPOLD STREET AND PROCEED A	S PER THE	DESCRIBED ABOVE.

		transport Department: Transport		GAZETTE LGKZNG06-2022-MAY REGION: ALL	
	SAME - SAME	Province of KwaZulu-Natal			
1) 3)	Applicant: JV GI ID NO. 59051006		2) 4)	Gazette Number: LGKZNG06-2022-MAY Applicant Address: 147 AVOCA HILLS DRIVE AVOCA HILLS DURBAN NORTH 4051	
5)	Existing Licence ID NO. 55052454	e Holder: VL GUMEDE 185084	6)	4051 Existing Licence Holder Address: 147 AVOCA HILLS DRIVE DURBAN KWA ZULU NATAL 4051	
7)	Type of applicat	ion: DECEASED TRANSFER	8)	Operating Licence Number: LGKZN1403001026	
9)	Vehicle Type: M		10)	1 X 15 (SEATED) + 0 (STANDING)	
11)	Region: GREAT	ER NORTH			
12.1	FROM THE STAF WITHIN NTUZUI HIGHWAY RIGH RIGHT INTO LIGI AND PROCEED	/A TOWNSHIP ALONG ITHENDELE DRIVE LE FINTO INTO M41 LEFT INTO UMHLANGA ROO HT HOUSE ROAD LEFT INTO AN ON RAMP T	E)NEAR KWANOZAZA SH EFT INTO NTUZUMA ACC CKS DRIVE INTO LIGHTI O THE M4 RIGHT INTO A	SHOPPING CENTRE ALONG ANY OF THE INNER CIRCLE ROUTES CCESS ROAD INTO INDUSTRIAL PARK ROAD LEFT INTO PHOEN THOUSE ROAD LEFT INTO TANAGER WAY RIGHT INTO LAGOON ARGYLE ROAD LEFT INTO UMGENI ROAD LEFT INTO UMGENI F INATIVE ROUTE ALONG THE M25 LEFT INTO THE N2 RIGHT INTO	ix I Drive Road
12.2		0049300 - KWAMASHU TO NTUZUMA		D, LEFT INTO NYALA ROAD, INTO ITHENDELE DRIVE AND PROCE	
	THE INNER CIRC 6.1.1 ALTERNAT FROM KWAMASI DRIVE, RIGHT IN INNER CIRCLE F 6.2. BESTER'S T. FROM BESTER'S ROUTE(S) 1 TO 4 6.3. KWAMASIU FROM KWAMASI ROAD, RIGHT IN NEAR BHEKUZU	LE ROUTES WITHIN NTUZUMA AND TO THE IVE ROUTE 4U MAIN TAXI RANK ON MALANDELA ROAD, ITO IBHUCU DRIVE, RIGHT INTO UMBHALAN SOUTES WITHIN NTUZUMA TAKE-OUT AND T AXI RANK TO NTUZUMA TAXI RANK, LEFT INTO NTUZUMA ACCESS 4 ABOVE, AND TO THE END POINT ON ITHEN CROSSROADS TO NTUZUMA 4U CROSSROADS TAXI RANK, LEFT INTO M TO ITHENDELE DRIVE AND PROCEED TO AI LU DRIVE TAXI RANK.	ERANK ON ITHENDELE INTO BHEJANE ROAD, IE, RIGHT INTO IHOBHE TO THE END POINT ON I ROAD, RIGHT INTO ITH IDELE DRIVE AND BHEI ALANDELA ROAD, LEFT	E DRIVE NEAR BHEKUZULU DRIVE. D, LEFT INTO NYALA ROAD, INTO UNDIYAZANA GROVE, INTO ING IE AVENUE, LEFT INTO ITHENDELE DRIVE AND PROCEED TO TH N ITHENDELE DRIVE NEAR BHEKUZULU DROVE. THENDELE DRIVE AND PROCEED TO ANY OF THE INNER CIRCLE	GCEBO IE E
12.3	FROM ITHENDEI RIGHT INTO KW RANK OR RIGHT FROM ITHENDEI	AMASHU HIGHWAY (M25) INTO NORTH COAS INTO LEOPOLD STREET RIGHT INTO WARV LE DRIVE TAXI RANK NEAR KWANOZAZA SH	ST ROAD INTO UMGENI VICK AVENUE INTO CEN IOPPING CENTRE ALON	ONG ANY OF ROUTES (S)1 TO 4 ABOVE INTO NTUZUMA ACESS R NI ROAD (PROCEED TO SOLDIER'S WAY AND TO SOLDIER'S WAY ENTENARY ROAD AND PROCEED TO CENTENARY ROAD TAXI R ONG ANY OF THE INNER CIRCLE ROUTES WITHIN NTUZUMA AS I T INTO INANDA ROAD (M21) INTO SEA COW LAKE ROAD RIGHT	Y TAXI ANK. PER
	NORTH COAST F	ROAD AND PROCEED TO THE END POINTS / ING POINT IN1.1 ABOVE INTO KWAMASHU	AS IN 1.1 ABOVE. HIGHWAY (M25 RIGHT IN	INTO THE N2 LEFT INTO INANDA ROAD (M21) OFF RAMP LEFT IN	
	FROM THE STAF		J HIGHWAY RIGHT INTO	AS IN1.1 TO THE N2 ALONG THE N2 LEFT INTO THE N3 ALONG THE N3 INT' NAD TAXI RANK OR INTO ALICE STREET RIGHT INTO SOLDIER'S '	
	FROM THE STAF RIGHT INTO BRI SOLDIER'S WAY	CKHILL ROAD INTO POINT ROAD RIGHT INT	O BAY TERRACÉ RIGHT IELD STREET AND PRO	D NORTH COAST ROAD INTO UMGENI ROAD LEFT INTO ARGYLE HT INTO STANGER STREET LEFT INTO ORDNANCE ROAD LEFT I OCEED TO SOLDIER'S WAY TAXI RANK OR INTO LEOPOLD STRE TENARY ROAD TAXI RANK.	NTO
12.4	2206MY2206RK0	0049296 - NTUZUMA TO PINETOWN			
	NTUZUMA TOWN N2 ALONG THE I LEFT INTO MOO AND	ISHIP ALONG ITHENDELE DRIVE LEFT INTO 12 LEFT INTO INANDA ROAD (M21) OFF RAM DIE STREET RIGHT INTO HILL STREET AND	NTUZUMA ACCEDD RC P RIGHT INTO UMGENI PROCEED TO THE END		D THE ROAD
	INTO OLD MAIN AND	ROAD RIGHT INTO MOODIE STREET RIGHT	INTO HILL STREET AND	SHT INTO THE N2 ALONG THE N2 INTO THE N3 INTO THE M13 RIG ID PROCEED TO THE END POINT ON HILL STREET.	
	VOLEK ROAD LE ESCOM ROAD R LEFT INTO MALC INTO HILL STRE	FT INTO SHEPSTONE ROAD LEFT INTO REC IGHT INTO OLD MAIN ROAD RIGHT INTO TR SOLM ROAD LEFT INTO ALBERT ROAD LEFT ET AND PROCEED TO THE TAXI RANK ON H	GENT STREET RIGHT IN AFFORD ROAD LEFT IN INTO ALEXANDER ROA	SHT INTO UMGENI ROAD (M9) ALONG THE M19 RIGHT INTO OTT INTO CHELSEA AVENUE LEFT INTO CHELSEA AVENUE LEFT INT NTO HILLCIIMB ROAD LEFT INTO KYALAMI ROAD INTO CIRCUIT DAD LEFT INTO OLD MAIN ROAD RIGHT INTO MOODIE STREET R	TO TROAD
12.5	2206MY2206U20	0049297 - NTUZUMA TO VERULAM			
	WITHIN NTUZUM LEFT INTO R102 APPROVED TAX	IA TOWNSHIP ALONG ITHENDELE DRIVE LE PASS WHITE HOUSE SHOPPING CENTRE A I RANK ON IRELAND STREET.	ÉT INTO NTUZUMA ACC	SHOPPING CENTRE ALONG ANY OF THE INNER CIRCLE ROUTE CCESS ROAD RIGHT INTO KWAMASHU HIGHWAY (M25) ALONG TH TO WICK STREET LEFT INTO IRELAND STREET AND PROCEED 1	HE M25
			ROAD INTO INDUSTRIA	IAL PARK ROAD LEFT INTO PHOENIX HIGHWAY LEFT INTO R02 A	AND
	RESTRICTION: N	IO PICKING UP OF PASSENGERS ON PHOEI	NIX HIGHWAY.		

		transport Department: Transport Province of KwaZulu-Natal	GAZETTE LGKZNG06-2022-MAY REGION: ALL
12.6	21004R2206MY0	00049299 - DURBAN TO NTUZUMA	
	HIGHWAY (M25)		EET INTO ALBERT STREET INTO UMGENI ROAD INTO NORTH COAST ROAD INTO KWAMASHU NG NTUZUMA ACCESS ROAD RIGHT INTO ITHENDELE DRIVE AND PROCEED TO NTUZUMA IMA.
			T ROAD LEFT INTO ALICE STREET LEFT INTO ALBERT STREET INTO UMGENI ROAD INTO ND PROCEED TO THE END POINT ALONG ROUTES IN5.1 ABOVE.
	TAXI RANK RIGI	IT INTO MARKET ROAD RIGHT INTO LEOP	EET LEFT INTO LEOPOLD STREET INTO CANONGATE ROAD OR FROM CENTENARY ROAD OLD STREET INTO CANONGATE ROAD INTO THE WESTERN FREEWAY (18) INTO THE N2 LEFT END POINT ALONG ROUTES IN5.1 ABOVE.
12.7	2206MY220B8S0	0201401 - NTUZUMA TO BRIDGE CITY	
			I RANK NEAR ENGINE GARAGE ALONG NTUZUMA INNER CIRCLE AND NTUZUMA ACCESS O BRIDGE CITY BOULEYARD TURN RIGHT TO IQOLA ROAD STRAIGHT UP TO BRIDGE CITY
	IMVUMI CRESCI LANE TURN RIG	ENT TURN RIGHT AT THE ROBOT TO BHEJ	N LEFT UFUDU, TURN RIGHT TO NOGWAJA STREET TURN LEFT IBULULU AVENUE TURN RIGHT ANE STREET , TURN RIGHT INGWE LANE, TURN RIGHT INGWE LANE, TURN RIGHT IMBABALA E CITY PARKING TURN RIGHT INKUNZANA ROAD TURN RIGHT INDLANZI LANE PICK AND

		transport Department: Transport Province of KwaZulu-Natal		GAZETTE LGKZNG06-2022-MAY REGION: ALL	
1)	Application Nun	nber: APP0140075	2)	Gazette Number: LGKZNG06-2022-MAY	
3) 5)	Applicant: NDO ID NO. 50080956 Association: VU	ZI EPHRAIM DLAMINI 346087 LAMEHLO TAXI OWNERS ASSOCIATION 9 Holder: NOT APPLICABLE	2) 4) 6)	Applicant Address: P.O.BOX 67611 SCOTTBURGH 4180 Existing Licence Holder Address:	
	ID NO. NOT APF	LICABLE		NOT APPLICABLE	
7)		ion: NEW OPERATING LICENCE	8)	Operating Licence Number: LGKZN1003000360	
9)	Vehicle Type: Mi Region: UGU-OG		10)	1 X 15 (SEATED) + 0 (STANDING)	
11) 12.1		055288 - TSHEKOMBE TO UMZINTO			
	FROM PICK-UP F ROADS SUCH AS ALONG ROAD N P188 THEN SET	POINTS IN SETTLEMENTS SUCH AS ESIKEBHENI, C 5 D1109, D1068, D1069, ETC, PROCEED ALONG RO, UMBER P77/0 AND JOIN ROAD NUMBER P197/3 WH DOWN PASSENGERS OF DERPARTING TO UMZINT R16 AND DRIVE BACK USING MAIN ROAD AND THE	AD NUMBER P77 A IICH LEADS TO AM FO. DRIVE ALONG	IDLAKAPHELI, ETC, THEN TRAVEL ALONG MARKED AND UNMARKEE IND PICK-UP PASSENGERS AT EMSAHWENI TAXI RANK THEN DRIVE IANDAWE JUCTION TAXI RANK AT THE CORNER PF P97/3 AND P197 /3 BECOMING MAIN ROAD IN UMZINTO AND TURN RIGHT INTO E TAXI RANK IN UMZINTO.	
			IING ROAD NUMBI	ER P197 /3 THEN DRIVE BACKWARDS USING THE SAME FORWARD	
12.2		0055297 - AMANDAWE TO SCOTTBURGH			
	FROM AMANDAWE JUCTION TAXI RANK PROCEED ALONG RI02/ P188 TURN RIGHT INTO R102 SCOTTBURGH DIRECTION THEN LEFT AIRTH STREET THEN PARK IN THE TAXI RANK IN SCOTTBURGH. REVERSE ROUTE: FOR PURPOSE OF SETTING DOWN PASSENGERS WHOSE DESTINATION POINTS IS PARK RYNE, PROCEED ALONG AIRTH STREET TOWARDS SCOTT STREET TRAFFIC CIRCLE THEN DRIVE BACK INTO AIRTH STREET AND DRIVE STRAIGHT THEN TURN LEFT INTO R02 AND FOLLOW THE SAME FORWARS ROUTE IN REVERSE, AS STATED ABOVE IN12. THE DIRECTION WILL LEAD BACK TO THE STARTING POINT IN AMANDAWE JUNCTION. TO PARK RYNE, PROCEED LEFT ALONG R102 AND DRIVE STRAIGHT INTO PARK RYNE TAXI RANK ON THE LEFT HAND SIDE. AFTER SETTING DOWN PASSENGERS USING THE ROAD R102 TO THE STARTING POINT.				
12.3	2206SP2206SH1	0055299 - AMAHLONGWA TO SCOTTBURGH			
	FORM PICK-UP POINTS IN AMAHLONGWA RURAL AREA ALONG ALL UNMARKED ROADS WHICH LEAD TO THE MAIN ROAD NUMBER 197/3, TURN LEFT INTO ROAD NUMBER P188 BECOMING R102 SCOTTBURGH DIRECTION THEN FOLLOW THR ROUTE AS STATED IN ROUTE12 ABOVE TO BOTH DESTINATION POINTS REVERSE ROUTE: SAME AS THE REVERSE ROUTE IN 12 ABOVE, THEN ALONG ROAD NUMBER P197/3 DRIVE BACK TO ALL PICK-UP POINTS USING THE SAME FORWARD ROUTES WHICJ WERE USE IN 12 ABOVE.				
12.4	22067422066O00055312 - MKHUNYA TO UMZINTO				
	P197/ 3 AND P18 REVERSE ROUT	8 THEN PROCEED ALONG P197/ 3 UNTIL ARRIVING E:	GAT A DESTINATIO		
12.5		RANK IN UMZINTO DRIVE BACKWARDS THEN PRO	DCEED ALONG TO	ALL THE PICK-UP POINTS.	
12.5	2206SW2206LS00055277 - DUDUDU TO DURBAN FROM DUDUDU TAXI RANK PICK-UP PASSENGERS FROM ALL MAIN SUCH AS DI 112 AND OTHER UNMARKED ROADS, THEN DRIVE ALONG ROAD NUMBER P77 BECOMING P77/ 0 WHICH BECOMES P197/3 TURN RIGHT INTO ROAD NUMBER P78 THEN LEFT INTO N2 FREEWAY TOWARDS NORTH AND DRIVE ALONG AS STATED IN ROUTEI ABOVE. ALTERNATIVELY: ALONG P197/3 TURN RIGHT INTO P188 THEN LEFT INTO N2 FREEWAY NORTH AND PROCEED AS STATED IN ROUTE1 ABOUVE.				
	P188 OR TAKE A THE SAME FOR	68A IN DURBAN DRIVE BACKWARDS AS STATED A IN OFF RAMP AT UMKOMAAS AND JOIN ROAD NUN WARD ROUTE.	IBER 178 TOWARD	IEN ALONG N2 FREEWAY EITHER TURN RIGHT INTO ROAD NUMBER IS THE LEFT THEN DRIVE BACK TO THE STARTING POINT USING	
12.6		0055290 - VULINDLELA RURAL AREA TO UMKOMAA			
	ETC THEN PROC EMSAHWENI TA THEN LEFT INTO A CORNER OF P	CEED ALONG CROWDER MAIN ROAD AND / OR D11 XI RANK THEN DRIVE BACKWARDS ALONG THE SA O ROAD NUMBERP78 AND PROCEED STRAIGHT TH ATTERSON STREET AND BISSET STREEET IN UMH	12 TOWARDS DUE AME ROADS. FRO HEN RIGHT INTO F	ONG MARKED AND UNMARKED ROADS SUCH AS 96 3, D152, D736, JUDU PICK-UP PASSENGERS AT TSHENKOMBE AREA AND M CROWDER MAIN ROAD TURN RIGHT INTO ROAD NUMBER PI97 /3 JOBINSON STREET AND LEFT INTO BISSET STREET THEN PARK AT	
	REVERSE ROUTE: FROM UMKOMAAS TAXI RANK JOIN PATTERSON STREET BECOMING MACLEAN STREET AND THEN PROCEED ALONG JOINING ROAD NUMBER 178 EITHER TURN RIGHT INTO CALENDULA AVENUE THEN PROCEED ALONG ROAD NUMBER 178 AND TURN RIGHT INTO P197/3 THEN JOIN CROWDER MAIN ROAD USING THE SAME FORWARD ROUTE IN REVERSE.				

		transport	GAZETTE
		Department:	LGKZNG06-2022-MAY
		Transport	REGION: ALL
	AND AND A	Province of KwaZulu-Natal	REGION. ALL
12.7	2206SL2206LS10	0055295 - AMANDAWE TO DURBAN	
	ABOVE IN ROUT	Έ1.	β RI02 / P188 TURN LEFT INTO N2 FREEWAY TOWARDS NORTH AND DRIVE ALONG AS STATED
	FREEWAY NORT	WE JUNCTION TAXI RANK PROCEED ALO TH AND THEN PROCEED AS STATED IN R f:	NG ROAD NUMBER P197 / 3 TURN RIGHT INTO ROAD NUMBER P78 THEN LEFT INTO N2 DUTE1. NG ROAD NUMBER P197/ 3 DRIVE STRAIGHT AND AFTER PASSING SAPPI THEN MAGABHENI
	AND TURN RIGH	IT AND JOIN N2 FREEWAY NORTH.	
12.8		00055270 - UMKOMAAS TO DURBAN	
	CONTINUE AND		TERSON STREET BECOMING HARVEY ROAD TURN LEFT INTO MOODIE STREET THEN ROH, AND PROCEED STRAIGHT ALONG R102 NORTH PASSING IIFRACOMBE, AND EITHER WARDS NORTH.
	ALTERNATIVEL	Υ.	
	RIGHT INTO N2 PASSENGERS A	ON RAMP PROCEED ALONG N2 FREEWA) IT A DESIGNATED AREA DRIVE BACK TO I FT AGAIN INTO ADAMS ROAD IN AMANZIN	EN ROUTE CONTINUE ALONG R102. TURN LEFT INTO R603 (KINGSWAY/WINKLESPRUIT) AND THEN LEFT INTO SEADOONE ROAD DOONSIDE OFF RAMP AFTER SETTING DOWN & FREEWAY NORTHWADS. TURN LEFT INTO ADAMS ROAD OFF RAMP AND LEFT INTO LEWIS ITOTI. TURN RIGHT INTO KINGSWAY R02 AND LEFT INTO ADAMS ROAD AND THEN DRIVE
	ALTERNATIVEL	<i>Ι</i> ,	
	HEATHER ROAD	AND LEFT AGAIN INTO DICKENS ROAD T RRIVAL AT PROSPECTON TURN LEFT IN	KINGSWAY AND THEN PROCEED ALONG RI02 PASSING KINGSWAY HISPITAL. LEFT INTO HEN RIGHT INTO № FREEWAY NORTHWARDS AND CONTINUED DRIVING ALONG THE O JOYNER ROAD BECOMING JEFFELS ROAD AND PROCEED ALONG THEN TURN RIGHT INTO ECTON ROAD THEN LEFT INTO № FREEWAY NORTHWARDS AND PROCEED ALONG TOWARDS
	ALTERNATIVEL	Υ.	
		D PROSPECTON ROAD AND RIGHT INTO (TH COAST ROAD TOWARDS MEREBANK T	OLD MAIN ROAD AND RIGHT INTO PRINCE MCWAYIZENI DRIVE. TURN RIGHT INTO M60 THEN HEN DURBAN.
	ALTERNATEVEL	_Y,	
	JOIN M4 INKOSI	ALBERT LUTHULI AND CONTINUE DRIVIN	NTO RANA ROAD THEN THEN LEFT INTO R102 TOWARDS DURBAN. PROCEED ALONG AND G ALONG M4, OR TURN LEFT INTO AN OFF RAMP NEAR CLAIRWOOD HORSE RACE COURSE 3HT INTO R102 SOUTH COAST ROAD THEN CARRY ON ALONG R102 SOUTH COAST ROAD.
	ALTERNATIVELY	ζ,	
			URN LEFT INTO M4 INKOSI ALBERT OR PRECEED ALONG QUALITY STREET THEN TURN LEFT HT INTO M4 ON RAMP AND DRIVE ALONG TOWARDS DURBAN. ALONG SOUTH COAST ROAD
	AND FINALLY TU (B) PROCEED A	JRN RIGHT INTO BEREA AND JOIN WEST ND JOIN WISLEY ROAD TOWARDS MAYD 7 RIGHT ON M5 TOWARDS UMBILO DIREC	GHT INTO R102 UMBILO DIRECTION AND PROCEED ALONG R102N BECOMING UMBILO ROAD STREET DN WARF THEN JOIN MYDON ROAD AND TURN LEFT INTO M1/MOORE ROAD. TION AGAIN INTO UMBILO ROAD BECOMING THEN DRIVE FORWARD AS STATED IN
12.9	2206SW2209WC	00055311 - UMKOMAAS TO UMGABABA.	
			TERSON STREET BECOMING HARVEY STREET THEN TURN LEFT INTO MOODIE STREET AND NG PASSING IIFRACOMBE THEN ARRIVE AT UMGABABA.
	REVERSE ROUT	'E: ANK IN UMGABABA JOIN R102 THEN DRIVE	ALONG BACK TO THE STARTING POINT.
12.10	-	0055286 - JONNY RURAL TO DURBAN	
		POINTS IN MARKED AND UNMARKED ROADING AS STATED IN ROUTE2 ABOVE TO TH	DS SUCH AS D971, D972, TWO STICKS ROAD, ETC. AND PROCEED ALONG ROAD NUMBER P77 E DESTINATION POINTS.
			RDS AS STATED IN THE REVERSE ROUTE2 ABOVE THEN FOLLOW THE DIRECTION AS GIVEN

1		transport		GAZETTE	
2		Department:			
		Transport		LGKZNG06-2022-MAY	
	AND AND AND A	Province of KwaZulu-Natal		REGION: ALL	
1)	Application Nur	nber: APP0140079	2)	Gazette Number: LGKZNG06-2022-MAY	
3)	Applicant: TA B ID NO. 6912235		4)	Applicant Address: P.O. BOX 154	
	Association: TH	IUTHUKANI TAXI ASSOCIATION (HARDING)		HARDING	
				4680	
5)		e Holder: NOT APPLICABLE	6)	Existing Licence Holder Address:	
	ID NO. NOT APP	PLICABLE		NOT APPLICABLE	
7)	Type of applica	tion: NEW OPERATING LICENCE	8)	Operating Licence Number: NOTAVAILABLE	
9)	Vehicle Type: M		0) 10)	1 X 14 (SEATED) + 0 (STANDING)	
11)	Region: UGU-O	GWINI			
12.1	2100HE32019O1	0150038 - HARDING TO MATATIELE			
	FROM AN APPROVED TAXI RANK IN HARDING EXIT AND TURN LEFT TO FIELD STREET, UPON REACHING THE INTERSECTION TURN LEFT INTO LIVINGSTONE STREET UNTIL YOU APPROACH LIVINGSTONE HAWKINS STREET INTERSECTION, TURN RIGHT INTO HAWKINS STREET LEADING TO 12, AT N2 TURN TO LEFT (WEST), PROCEED VIA KOKSTAD (OFF LOAD), CEDARVILLE (OFF–LOAD) PROCEED UNTIL YOU REACH MATATIELE TAXI RANK AND USE THE SAME ROUTE ON RETURN.				
12.2	2100HE61002P1	0150056 - HARDING TO CARLETONVILLE (NW)			
	FROM APPROVED TAXI RANK IN HARDING EXIT AND TURN LEFT TO FIELD STREET, UPON REACHING THE INTERSECTION TURN LEFT INTO LIVINGSTONE STREET UNTIL YOU APPROACH LIVINGSTONE /HAWKINS STREET INTERSECTION, TURN RIGHT INTO HAWKINS STREET LEADING TO N AT N2 JOIN R56, PASS UMZIMKULU, IXOPO, MOOI RIVER, HARRISMITH, WARDEN VILLERS, VEREENINING (DROP & PASS), JOIN N2 TO CARTONVILLE TAXI RANK (DROP & PASS) JOIN N2 TO CARLETON TAXI RANK AND ON RETURN USE THE SAME ROUTE.				
12.3	2100HE6100G71	0150059 - HARDING TO ORKNEY			
	FROM APPROVED TAXI RANK IN HARDING EXIT AND TURN LEFT TO FIELD STREET, UPON REACHING THE INTERSECTION TURN LEFT INTO LIVINGSTONE STREET UNTIL YOU APPROACH LIVINGSTONE / HAWKINS STREET INTERSECTION, TURN RIGHT INTO HAWKINS STREET LEADING TO X, AT N2 JOIN R56 PASS UMZIMKULU, IXOPO, RICHMOND, PIETERMARITZBURG (DROP AND PASS), JOIN THE N3 PASS HOWICK, MOOI RIVER, HARRISMITH, TURN TOWARDS BETLEHEM, PASS BETLEHEM, LANDRY& KROONSTAD AND STRAIGHT TO THE TAXI RANK IN ORKNEY AND USE THE SAME ROUTE ON RETURN.				
12.4	2100HE6100IN1	0150055 - HARDING TO RUSTENBURG			
	FROM APPROVED TAXI RANK IN HARDING EXIT AND TURN LEFT TO FIELD STREET, UPON REACHING THE INTERSECTION TURN LEFT INTO LIVINGSTONE STREET UNTIL YOU APPROACH LIVINGSTONE / HAWKINS STREET INTERSECTION, TURN RIGHT INTO HAWKINS STREET LEADING № AT N2 JOIN R56, PASS UMZIMKULU, IXOPO, RICHMOND, PIETERMARITZBURG (DROP AND PASS), JOIN № TO JOHANNESBURG PROCEED UNTIL YOU JOIN N1 NORTH GOING PASS BOKSBURG, JOIN N1 TO PRETORIA TURN INTO R562, PROCEED UNTIL JOINING R511 PROCEED TO N4 TO RUSTENBURG TAXI RANK AND USE THE SAME ROUTE ON RETURN.				
12.5	22026D11008Z10	0052026 - HARDING TO JOHANNESBURG			
	AND JOIN ALEX VILLIERS, HEIDI	ANDRA ROAD INTO COMMERCIAL STREET IN PIETERM/ ELBERG, BOKSBURG, SPRUIT, ALBERTON AND JOINING	ARITZBURG, M2 TO RISSII	O N2, JOIN R56, PASS UMZIMKHULU, RICHMOND, THORNVILLE, JOIN N3 AND PASS HOWICK, MOOI RIVER, HARRISMITH, WARDEN, < STREET AND TURN RIGHT INTO DE VILLIERS IN JOHANNESBURG IRG. OFFLOAD, LOAD AND RETURN ALONG THE FORWARD ROUTE	
12.6	22026D21004R1	0052004 - HARDING TAXI RANK TO DURBAN.			
	APPROVED TAXI RANK IN HARDING, TURN LEFT TO FIELD STREET UPON REACHING THE INTERSECTION, TURN LEFT INTO LIVINGSTONE STREET UNTIL APPROACHING LIVINGSTONE / HAWKINS STREET INTERSECTION, TURN RIGHT INTO HAWKINS STREET LEADING TO №. PROCEED ALONG № AND TURN TO THE RIGHT (EAST) PROCEED AND TURN LEFT INTO JOYNER ROAD, TURN LEFT INTO PROSPECTON ROAD, TURN RIGHT TO WILCOX ROAD, TURN RIGHT TO OLD MAIN ROAD (TE HUIS), TURN RIGHT TO MOBENI ROAD JOIN HIMALAYAS ROAD (PENDLEBURY ROAD), TO RANK59A (OFFLOAD & LOAD), (SWINTON ROAD), PROCEED TO № UNTIL YOU JOIN SMITH STREET, WARWICK AVENUE, OLD DUTCH ROAD, CENTENARY UNTIL YOU JOIN SMITH STREET, WARWICK AVENUE, OLD DUTCH ROAD, CENTENARY UNTIL YOU REACH RANK B. OFFLOAD, LOAD AND RETURN ALONG THE FORWARD ROUTE IN REVERSE.				
12.7	22026D22024E1	0052009 - HARDING TAXI RANK TO KOKSTAD.			
	STREET UNTIL	YOU APPROACH THE LIVINGSTONE / HAWKINS STREET	INTERSECTI	EACHING THE INTERSECTION, TURN LEFT INTO LIVINGSTONE ON TURN RIGHT INTO HAWKINS STREET LEADING TO 12. IVED TAXI RANK IN KOKSTAD TAXI RANK OFFLOAD, LOAD AND	
12.8	22026D22026D0	0052007 - HARDING TAXI RANK TO IZINGOLWENI.			
	STREET UNTIL	YOU APPROACH THE LIVINGSTONE / HAWKINS STREET	INTERSECTI	EACHING THE INTERSECTION YOU TURN LEFT INTO LIVINGSTONE ON; TURN RIGHT INTO HAWKINS STREET LEADING TO NO. TO THE RIGHT INTO APPROVED TAXI RANK IN IZINGOLWENI.	
12.9	22026D22026D0	0052010 - HARDING TAXI RANK TO EGUGWINI.			
	STREET UNTIL A ALONG N2 AND GUGWINI. OFFL	APPROACHING THE LIVINGSTONE / HAWKINS STREET I TURN TO THE RIGHT, PROCEED UNTIL YOU TURN TO T OAD, LOAD AND RETURN ALONG THE FORWARD ROUT	NTERSECTIO	CHING THE INTERSECTION, TURN LEFT INTO LIVINGSTONE N; TURN RIGHT INTO HAWKINS STREET LEADING TO N2. PROCEED UMZIMKULU ROAD AND PROCEED INTO APPROVED TAXI RANK IN IE.	
12.10	22026D22026D0	0052011 - HARDING TO KWA-JALI			
	STREET UNTIL	APPROACHING THE LIVINGSTONE / HAWKINS STREET I	NTERSECTIO	CHING THE INTERSECTION, TURN LEFT INTO LIVINGSTONE N; AND TURN RIGHT INTO HAWKINS STREET LEADING TO N. FFT (WEZA ROAD), PROCEED AGAIN INTO APPROVED TAXI RANK IN EVERSE.	

		transport		GAZETTE
- Ch		Department:	_	LGKZNG06-2022-MAY
K		Transport Province of KwaZulu-Na	ital	REGION: ALL
12.11	FROM APPROVE	APPROACHING THE LIVINGSTONE / TURN LEFT (WEST) PROCEEDS IN	EFT TO FIELD STREET UPON REACHING THE INTEF HAWKINS STREET INTERSECTION; TURN RIGHT IN TO APPROVED TAXI RANK IN IKHWEZI (WEZA ROAI	TO HAWKINS STREET LEADING TO N2. PROCEED
12.12	22026D22026D00	0052013 - HARDING TAXI RANK TO \	WEZA SAWMILL.	
	STREET UNTIL Y	OU APPROACH THE LIVINGSTONE IG N2 AND TURN LEFT (WEZA ROAL	EFT TO FIELD STREET UPON REACHING THE INTEF / HAWKINS STREET INTERSECTION; TURN RIGHT D) INTO APPROVED TAXI RANK IN SAWMILL. OFFLC	INTO HAWKINS STREET LEADING TO N2.
12.13	22026D22026D00	0052014 - HARDING TAXI RANK TO H	KWA MBOTHO.	
	UNTIL APPROAC	HING THE LIVINGSTONE / HAWKIN	EFT TO FIELD STREET UPON REACHING THE INTEF IS STREET INTERSECTION, TURN RIGHT INTO HAW ROVED TAXI RANK IN KWAMBOTHO. OFFLOAD, LOA	KINS STREET LEADING TO N2. PROCEED ALONG
12.14	22026D22026D00	0052015 - HARDING TO SANTOMBE		
	STREET UNTIL A	APPROACHING LIVINGSTONE / HAW TURN RIGHT (EAST), PROCEED INT	EFT TO FIELD STREET UPON REACHING THE INTEF VKINS STREET INTERSECTION, TURN RIGHT INTO H TO APPROVED TAXI RANK IN SANTOMBE. OFFLOAE	HAWKINS STREET LEADING TO N2. PROCEED
12.15	22026D22026D00	0052016 - HARDING TAXI RANK TO I	NYUSWA.	
	STREET UNTIL Y	YOU APPROACH THE LIVINGSTONE IG N2 AND TURN RIGHT (EAST), PR	EFT TO FIELD STREET UPON REACHING THE INTEF / HAWKINS STREET INTERSECTION; TURN RIGHT OCEED INTO APPROVED TAXI RANK IN NYUSWA. C	INTO HAWKINS STREET LEADING TO N2.
12.16	22026D22026D00	0052017 - HARDING TO RIETVLEI		
	STREET UNTIL A ALONG N2 AND	APPROACHING THE LIVINGSTONE/H TURN LEFT (WEZA) PROCEED UNT	EFT TO FIELD STREET UPON REACHING THE INTEF HAWKINS STREET INTERSECTION; TURN RIGHT IN IL YOU JOIN #56 (MANUBER) AND TURN RIGHT ANE HE FORWARD ROUTE IN REVERSE.	TO HAWKINS STREET LEADING TO N2. PROCEED
12.17	22026D22026D00	0052018 - HARDING TO NGUNJINI		
	STREET UNTIL Y PROCEED ALON	YOU APPROACH THE LIVINGSTONE IG N2 AND TURN LEFT AND PROCE	EFT TO FIELD STREET UPON REACHING THE INTEF / HAWKINS STREET INTERSECTION; TURN RIGHT ED UNTIL YOU TURN TO THE RIGHT AT SINGISI RO THE FORWARD ROUTE IN REVERSE.	INTO HAWKINS STREET LEADING TO N2.
12.18		0052019 - HARDING TO KWA-GQIGC		
	UNTIL APPROAD	CHING THE LIVINGSTONE / HAWKIN LEFT AND PROCEED ALONG BIZAN	EFT TO FIELD STREET UPON REACHING THE INTE IS STREET INTERSECTION, TURN RIGHT INTO HAW A ROAD UNTIL YOU TURN TO THE LEFT TO KWA-G JRN ALONG THE FORWARD ROUTE IN REVERSE.	KINS STREET LEADING TO N2. AT HAWKINS
12.19		0052020 - HARDING TO KWAMACHI		
	LEFT INTO LIVIN	IGSTONE STREET UNTIL YOU APPF U TURN TO THE LEFT TO KWAMAC	O FIELD STREET UPON REACHING THE LIVINGSTO ROACH THE LIVINGSTONE / HAWKINS STREET YOU HI ROAD F58 AND PROCEED INTO APPROVED TAXI	TURN TO THE LEFT AND PROCEED WITH BIZANA
12.20		0052021 - HARDING TO UMZIMKHUL		
		ED TAXI RANK IN HARDING PROCEE JRN ALONG THE FORWARD ROUTE	ED ALONG HAWKINS STREET INTO №, JOIN R56 TO E IN REVERSE.	APPROVED TAXI RANK UMZIMKHULU. OFFLOAD,
12.21		0052022 - HARDING TO BIZANA.		
	INTO R56 TO AP ROUTE IN REVE	PROVED TAXI RANK IN BIZANA IN T RSE.	ALONG HAWKINS STREET INTO N2, PROCEED UNT THE EASTERN CAPE. OFFLOAD, LOAD AND RETURN	N ALONG THE FORWARD ROUTE FORWARD
12.22	THEN TURN LEF		ANK IN HARDING PROCEED ALONG HAWKINS STR RN LEFT INTO R61 (PHAKADE) PROCEED INTO APPF ARD ROUTE IN REVERSE.	
	ALTERNATIVELY HARDING.	(: TURN AT MAGUSHENI (RG1) TOWA	ARDS BIZANA, TURN LEFT AND JOIN HARDING ROA	D AT THE NOMLACU TURN OFF PROCEED TO
12.23	TURN LEFT TOW (DROP OFF), PR	VARDS UMTATA AND TURN LEFT IN OCEED ALONG R61 TO LUSIKISIKI ⁻	ANK IN HARDING PROCEED ALONG HAWKINS STR ITO R61 (PHAKADE) PROCEDD AND TURN RIGHT AT TAXI RANK. OFFLOAD, LOAD AND RETURN ALONG ARDS BIZANA, TURN LEFT AND JOIN HARDING ROA	T MAGUSHENI AND PROCEED TO FLAGSTAFF THE FORWARD ROUTE IN REVERSE.
12.24	22026D22067A10	0052006 - HARDING TO PORT SHEP	STONE	
	UNTIL APPROAC	CHING THE LIVINGSTONE / HAWKIN N TO THE RIGHT (EAST) AND PROC	TO FIELD STREET UPON REACHING THE INTERSEC IS STREET INTERSECTION, AND TURN RIGHT INTO SEED TO APPROVED TAXI RANK IN PORT SHEPSTO	HAWKINS STREET LEADING TO N2. PROCEED

		transport Department: Transport Province of KwaZulu-Natal	GAZETTE LGKZNG06-2022-MAY REGION: ALL
12.25	25 22026D22068T10052008 - HARDING TAXI RANK TO PIETERMARITZBURG. FROM HARDING TAXI RANK, TURN LEFT TO FIELD STREET, UPON REACHING THE INTERSECTION, TURN LEFT INTO LIVINGSTONE STREET UNTIL APPROACHING THE LIVINGSTONE / HAWKINS STREET INTERSECTION AND TURN RIGHT INTO HAWKINS STREET LEADING TO N. AT N., TURN TO THE LEFT (WEST) PROCEED UNTIL TURNING RIGHT TO R56. PROCEED ALONG R56 AND PASS UMZIMKULU, IXOPO, RICHMOND, AND AT PIETERMARITZBURG EITHER TURN LEFT INTO COLLEGE ROAD OR TURN LEFT INTO COMMERCIAL ROAD UNTIL JOINING LONGMARKET STREET INTO APPROVED TAXI RANK IN PIETERMARITZBURG, OFFLOAD, LOAD AND RETURN ALONG THE FORWARD ROUTE IN REVERSE.		
	ONLY DROP OF	F AT MZIMKHULU, IXOPO AND RICHMOND.	
12.26	FROM APPROVE	A ROAD INTO COMMERCIAL STREET IN PIETERMA EM, SENEKAL, WINBURG, JOIN R73 TO VIRGINIA IN	KINS STREET INTO №, JOIN R56, PASS UMZIMKHULU, RICHMOND, THORNVILLE, AND RITZBURG, JOIN № AND PASS HOWICK, MOOI RIVER, HARRISMITH, JOIN № AND 'O WELKOM TAXI RANK. OFFLOAD, LOAD AND RETURN ALONG THE FORWARD

2		transport Department:		GAZETTE LGKZNG06-2022-MAY
4		Transport Province of KwaZulu-Natal		REGION: ALL
1)	Application Nun	nber: APP0140088	2)	Gazette Number: LGKZNG06-2022-MAY
3)	Applicant: SHAZ ID NO. 52021657 Association: IZI		4)	Applicant Address: PO BOX115 IZINGOLWENI 4200
5)	Existing Licence ID NO. NOT APF	Holder: NOT APPLICABLE	6)	Existing Licence Holder Address: NOT APPLICABLE
7)	Type of applicat	ion: NEW OPERATING LICENCE	8)	Operating Licence Number: LGKZN1003000626
9)	Vehicle Type: M	NIBUS	10)	1 X 14 (SEATED) + 0 (STANDING)
11)	Region: UGU-OGWINI			
12.1	21008S21008S00050687 - IZINGOLWENI TO EDEN STORE			
	FROM IZINGOLWENI TAXI RANK TAKE F284 TO EDEN STORE APPROVED TAXI RANK. OFFLOAD, LOAD AND RETURN ALONG THE FORWARD ROUTE IN REVERSE.			
12.2	2 21008S2100HE10050765 - IZINGOLWENI TO PORT SHEPSTONE TAXI RANK.			
	FROM IZINGOLWENI TAXI RANK TAKE F284, THEN TURN LEFT TO N2-22 STRAIGHT THROUGH TO PORT SHEPSTONE TAXI RANK AND RETURN ALONG THE SAME ROUTE.			
12.3	21008S21008S00	0050769 - IZINGOLWENI TO THONJENI / MAHLABATH	HINI.	
	FROM IZINGOLV	VENI TAXI RANK, TURN LEFT TO №-22, TURN RIGHT	TO D860 TO TH	ONJENI / MAHLABATHINI AND RETURN ALONG THE SAME ROUTE.
12.4	21008S21008S00	050773 - IZINGOLWENI TO THUNGWA TAXI RANK.		
	FROM IZINGOLV FORWARD ROU		TO D1084 TO TH	UNGWA TAXI RANK. OFFLOAD, LOAD AND RETURN ALONG THE
12.5	2209WC2209WC	00050609 - IZINGOLWENI TO GCILIMA BAMBULA		
		ED TAXI RANK IN IZINGOLWENI, INTO P284. PROCEE GCILIMA TAXI RANK, OFFLOAD, LOAD AND RETURN		NTO APPROVED TAXI RANK BAMBULA TAXI RANK, TURN LEFT TO RWARD ROUTE IN REVERSE.
12.6	22064C2206LS10	0050681 - IZINGOLWENI TO CHIBINI		
		ED TAXI RANK IN IZINGOLWENI TURN RIGHT INTO P THE FORWARD ROUTE IN REVERSE.	284,INTO N2,TUR	N LEFT INTO P58, TO CHIBINI TAXI RANK. OFF LOAD, LOAD AND
	21008S21004R10	0050684 - IZINGOLWENI TO DURBAN		
12.7				
12.7		ED TAXI RANK IN IZINGOLWENI, TURN LEFT INTO N2), LOAD AND RETURN ALONG THE FORWARD ROUT		EFT INTO M4. PROCEED ALONG M4 TO DURBAN APPROVED TAXI
12.7	RANK. OFFLOAD			EFT INTO M4. PROCEED ALONG M4 TO DURBAN APPROVED TAXI
	RANK. OFFLOAD), LOAD AND RETURN ALONG THE FORWARD ROUT 1050709 - IZINGOLWENI RURAL TO HARDING VENI TAXI RANK TURN LEFT TO N2-22.PROCEED ALC	TE IN REVERSE.	EFT INTO M4. PROCEED ALONG M4 TO DURBAN APPROVED TAXI
	RANK. OFFLOAD 21008S21008S00 FROM IZINGOLV FORWARD ROU), LOAD AND RETURN ALONG THE FORWARD ROUT 1050709 - IZINGOLWENI RURAL TO HARDING VENI TAXI RANK TURN LEFT TO N2-22.PROCEED ALC	TE IN REVERSE.	

		transport Department: Transport Province of KwaZulu-Natal		GAZETTE LGKZNG06-2022-MAY REGION: ALL
1)	Application Nun	nber: APP0140090	2)	Gazette Number: LGKZNG06-2022-MAY
3)	Applicant: E MH ID NO. EN03205 Association: NC	20	4)	Applicant Address: WARD 09 KWAXOLO TRIBAL AUTHORITY GCILIMA LOCATION MARGATE 4275
5)	Existing Licence ID NO. NOT APP	Bit Holder: NOT APPLICABLE LICABLE	6)	Existing Licence Holder Address: NOT APPLICABLE
7)	Type of applicat	ion: NEW OPERATING LICENCE	8)	Operating Licence Number: NOTAVAILABLE
9)	Vehicle Type: M	NIBUS	10)	1 X 15 (SEATED) + 0 (STANDING)
11)	Region: UGU-O	GWINI		
12.1	GCILIMA LOCAT MY ROUTE STAF SNOTHANDO ZC IN OKHUSHWINI TOWARDS THOP GCILIMA CLINIC INFO CENTRE IN SOUTH BROOM, SHEPSTONE SE WILL PASS THR WILL GO TO MEI IN THE AFTERNI I START AT MER THERE I WILL G	INDI, SBULELO NTSEBESHE AND SBANI ZONDI AT FEI LOCATION FROM FEEL GOOD TUCK SHOP THEN I WI COTHE SPORT GROUND I WILL PICK-UP AVELA SHUSI I WILL PICK-UP LISAKHANYA LANGAZANE, AND ALON I MATSHEKETSHENI I WILL PICK-UP SISONESIPHO MK TURN INTO R61-N2 TOWARDS RAMSGATE TOWN, CA NIOR SCHOOL, THEN I WILL GO TO NEW BEGINNINGS DUGH MBANGO BRIDGE GOING TO R. A ENGER PRIM RLEWOOD PRIMARY SCHOOL MY LAST DROP OFF TH DON FROM 13:00 TO 16:30 LEWOOD PRIMARY SCHOOL PICK-UP POINT THEN R.	VINI THEN I PIC EL GOOD TUCK-UP BAI HA, PRINCE NC DIWE NZIMAND ZADI THAT'S MY RRY ON WITH I S, FROM THERE ARY SCHOOL, I EN I WILL PARH A ENGER CRO PRE SCHOOL,	SS THE MBANGO BRIDGE TO PORT SHEPSTONE PRIMARY, FROM DRIVE THROUGH TOWN TO PORT SHEPSTONE SENIOR THE PICK-

		transport Department: Transport Province of KwaZulu-Natal		GAZETTE LGKZNG06-2022-MAY REGION: ALL
1)	Application Nun	nber: APP0140092	2)	Gazette Number: LGKZNG06-2022-MAY
3)	Applicant: MT M ID NO. 70081205 Association: IMI		4)	Applicant Address: PLOT 2331 BUTHELEZI ROAD IMBALI UNIT3 PIETERMARITZBURG 3219
5)	Existing Licence ID NO. 62072453	e Holder: D MAPHUMULO 324087	6)	Existing Licence Holder Address: PO BOX 18633 IMBALI KWA-ZULU NATAL 3217
7)	Type of applicat	ion: DECEASED TRANSFER	8)	Operating Licence Number: LGKZN0403002385
9)	Vehicle Type: M		10)	1 X 15 (SEATED) + 0 (STANDING)
11)	Region: UMGUN	IGUNDLOVU		
12.1	22069J238QHB00049432 - IMBALI UNIT BB TO SLATTER STREET PMB FROM TAXI RANK AT UNIT BB ALONG N ROAD, INTO N10 ROAD, INTO WILLOWFONTEIN ROAD, INTO FJ SITHOLE ROAD, LEFT INTO SUTHERLAND ROAD, RIGHT INTO EDENDALE ROAD, RIGHT INTO LONGMARKET STREET, (JABU NDLOVU STREET), LEFT INTO RETIEF STREET, LEFT INTO PIETERMARITZ STREET TO DESTINATION AT SLATTER STREET TAXI RANK PIETERMARITZBURG. RETURN. FROM SLATTER STREET TAXI RANK INTO PIETERMARITZ STREET TO WEST STREET TAXI RANK, RIGHT INTO LOOP STREET, INTO EDENDALE ROAD, LEFT INTO SUTHERLAND, RIGHT INTO FJ SITHOLE INTO WILLOWFONTEIN ROAD TO N10 INTO TAXI RANK AT UNIT BB. RESTRICTION NO PIECKING UP AND DROPPING OFF ON ROUTE BETWEEN UNIT BB AND RANK IN PIETERMARITZBURG CENTRAL.			LOVU STREET), LEFT INTO RETIEF STREET, LEFT INTO IARITZBURG. TAXI RANK, RIGHT INTO LOOP STREET, INTO EDENDALE ROAD, N10 INTO TAXI RANK AT UNIT BB.
12.2	22069J238QHB00049433 - IMBALI UNIT 18 TO SLATTER STREET PMB FROM RANK AT IMBALI UNIT 18 ALONG ROAD T3 INTO WILLOWFONTEIN ROAD FROM HERE SAME ROUTE AS ROUTE 1: FROM TAXI RANK AT UNIT BB ALONG N1 ROAD, INTO N10 ROAD, INTO WILLOWFONTEIN ROAD,INTO FJ SITHOLE ROAD, LEFT INTO SUTHERLAND ROAD, RIGHT INTO EDENDALE ROAD, RIGHT INTO LONGMARKET STREET, (JABU NDLOVU STREET), LEFT INTO RETIEF STREET, LEFT INTO PIETERMARITZ STREET TO SLATTER STREET RANK PIETERMARITZBURG. RETURN FROM SLATTER STREET RANK INTO PIETERMARITZ STREET TO WEST STREET RANK, INTO WEST STREET, RIGHT INTO LOOP STREET, INTO EDENDALE ROAD LEFT INTO SUTHERLAND, RIGHT INTO FJ SITHOLE INTO WILLOWFONTEIN ROAD INTO T3 TO RANK IN UNIT 18 RESTRICTION SAME RESTRICTION AS IN ROUTE 1.			

		ransport		GAZETTE	
2	Tr	ansport			
	Pr	ovince of KwaZulu-Natal		REGION: ALL	
1)	Application Number		2)	Gazette Number: LGKZNG06-2022-MAY	
3)	Applicant: SW MAPI ID NO. 54051952470 Association: CALUZ		4)	Applicant Address: P O BOX 374 EDENDALE PIETERMARITZBURG 3201	
5)	Existing Licence Ho ID NO. NOT APPLIC	Ider: NOT APPLICABLE ABLE	6)	Existing Licence Holder Address: NOT APPLICABLE	
7)	Type of application:	NEW OPERATING LICENCE	8)	Operating Licence Number: LGKZN0403001106	
9)	Vehicle Type: MINIB	a	10)	1 X 15 (SEATED) + 0 (STANDING)	
11)	Region: UMGUNGU				
12.1	2206962100H3000476 DOWN OF PASSENG		IK TO POINT W	ITHIN THE PROVINCE OF KZN ONLY.NO PICKING UP OR SETTING	
12.2	22069B22069B000508	46 - HAREWOOD / DAMBULA			
		AREWOOD TERMINUS (KPE0050) TO PROFESSOF IZA, MR7, MOSES MABHIDA (EDENDALE), LANGAI			
		PROFESSOR NYEMBEZI (SYMONS CENTRE) TAX Z STREET, PINE STREET, EDENDALE, MR7, CALU		P00093) TO HAREWOOD TERMINUS (KPE050).	
	ALTERNATIVE ROUT	NGS			
	INBOUND: C19, C9, C	ALUZA, MR7, MOSES MABHIDA (EDENDALE), LAN	GALIBALELE (I	ONGMARKET STREET), RETIEF STREET, CHURCH STREET.	
	FROM: C19, C9, CALU BOURKE STREET, CI		LIBALELE (LON	IGMARKET STREET), RETIEF STREET, PIETERMARITZ STREET,	
		JZA, MR7, MOSES MABHIDA (EDENDALE), LANGAI TREET, BOSHOFF STREET.	LIBALELE (LON	IGMARKET STREET), RETIEF STREET, PIETERMARITZ STREET,	
	OUTBOUND				
	FROM : PIETERMARI CALUZA, C9, C19.	TZ STREET, WEST STREET BUS / TAXI STATION, N	WEST STREET	, JABU NDLOVU STREET, MOSES MABHIDA (EDENDALE), MR	
	FROM: PIETERMARIT C19.	Z STREET, WEST STREET BUS / TAXI STATION, V	VEST STREET,	BURGER STREET, MOSES MABHIDA (EDENDALE), MR CALUZA, C9,	
	(EDENDALE), MR7, C	ALUZA, C9, C19.	VEST STREET,	PRINCE ALFRED STREET, CAMPSDRIFT, MOSES MABHIDA	
12.3		897 - CALUZA / KWA-RISHO			
				IBEZI (SYMONS CENTRE) TAXI TERMINAL (KP@093).	
		MR7, MOSES MABHIDA (EDENDALE), LANGALIBAL			
				PC0093) TO CALUZA RESERVOIR TERMINUS (KPE0043).	
		Z STREET, PINE STREET, MOSES MABHIDA (EDE	NDALE), MR7, (CALUZA, C1.	
	ALTERNATIVE ROUT	NGS			
				(LONGMARKET STREET), RETIEF STREET, CHURCH STREET.	
	FROM: C1, CALUZA, STREET, CHURCH S		ELE (LONGMA	RKET STREET), RETIEF STREET, PIETERMARITZ STREET, BOURKE	
	FROM: C1, CALUZA, CHURCH STREET, B	/IR7, MOSES MABHIDA (EDENDALE), LANGALIBAL DSHOFF STREET	ELE (LONGMA	RKET STREET), RETIEF STREET, PIETERMARITZ STREET, SYMONS,	
	OUTBOUND				
	FROM: PIETERMARIT CALUZA, C1.	Z STREET, WEST STREET BUS / TAXI STATION, V	VEST STREET,	JABU NDLOVU STREET, MOSES MABHIDA (EDENDALE), MR	
	FROM: PIETERMARI	Z STREET, WEST STREET BUS / TAXI STATION, V	VEST STREET,	BURGER STREET, MOSES MABHIDA (EDENDALE), MR, CALUZA, C1.	
	FROM: PIETERMARITZ STREET, WEST STREET BUS / TAXI STATION, WEST STREET, PRINCE ALFRED STREET, CAMPSDRIFT, MOSES MABHIDA IEDENDALE). MR7. CALUZA. C1.				



		transport Department: Transport Province of KwaZulu-Natal		GAZETTE LGKZNG06-2022-MAY REGION: ALL
	Application Num	nber: APP0140107		Gazette Number: LGKZNG06-2022-MAY
1) 3)	Applicant: MP M ID NO. 85061059	ILAMBO	2) 4)	Applicant Address: P.O. BOX 1086 VRYHEID KWAZULU - NATAL
5)	Existing Licence ID NO. NOT APF	e Holder: NOT APPLICABLE PLICABLE	6)	3100 Existing Licence Holder Address: NOT APPLICABLE
7) 9) 11)	Type of applicat Vehicle Type: M Region: ZULULA		8) 10)	Operating Licence Number: LGKZN0803000586 1 X 15 (SEATED) + 0 (STANDING)
12.1	2100M11000FT10	0047692 - VRYHEID TO WANDERERS & WOLMARANS (W	ANDERERS 8	WOLMARANS)
	STREET, LEFT II PASSING GREYI	NTO JOUBERT STREET, THEN RIGHT AGAIN INTO PIENA	AAR STREET, JOIN N3 PASS	REET, INTO 84 AND TURN RIGHT INTO N11 INTO LAINGSNEK IN VOLKRUST, THEN CONTINUE WITH 83 PAST STANDERTON, ING HEIDELBERG TURN LEFT TO M2 WEST,TURN INTO RISSIK JRG, AND RETURN USING THE SAME ROUTE
12.2	FROM VRYHEID PASS GLENCOE	, CONTINUE WITH THE SAME ROAD AND JOIN N11 AND		ME R33 CONTINUE WITH SAME ROAD PASS DUNDEE JOIN R602 ITH THE SAME ROAD UNTIL REACHING LADYSMITH TAXI RANK,
12.3		SING THE SAME ROUTE 176473 - VRYHEID TO JOHANNESBURG		
	FROM VRYHEID PROCEED WITH BETHAL AND JO	PLAZA TAXI RANK INTO STREET CRESCENT ROAD TUP R33 AND TURN LEFT INTO N2 CONTINUE WITH N2 INTO IN M17, CONTINUE AND PASS LEANDRA, PROCEED WITI INTO RISSIK STREET, INTO DE VILLIERS INTO WANDEF) PIET RETIEF H N17, PASS §	9 TURN LEFT INTO P34/4 CONTINUE WITH PAULPIETERSBURG F CONTINUE WITH N2 INTO ERMELO, CONTINUE WITH N2 PASS SPRINGS PASS TOLL GATE AND JOIN N3 PROCEED WITH N3 JOIN TAXI RANK IN JOHANNESBURG RETURN JOURNEY SAME AS
12.4	FROM VRYHEID PASS NGOME P			TO R66, CONTINUE WITH THE SAME ROAD, TURN RIGHT INTO R618, INTO NONGOMA TAXI RANK AND RETURN USING THE SAME
12.5	ROUTE 2100M12206YW1	10047695 - VRYHEID PLAZA TAXI RANK TO MAHLABATHI	INI	
	TURN RIGHT IN	TO MAHLABATHINI THEN PROCEED TO MASHONA TAXI		IE ROAD TURN LEFT INTO R66 AND CONTINUE WITH R66, THEN ETURN USING THE SAME ROUTE
12.6	2100M121005B1	0047696 - VRYHEID PLAZA TAXI RANK TO EMPANGENI		
	ROAD, PASS ME	PLAZA TAXI RANK IN VRYHEID INTO STRETCH CRESCE ELMOTH TURN LEFT TO NKWALINI, CONTINUE THE SAM IEY: SAME AS FORWARD JOURNEY.	ENT, TURN LE E ROAD AND	FT INTO EAST STREET INTO R 4 AND CONTINUE WITH THE SAME TURN RIGHT INTO EMPANGENI TAXI RANK AND RETURN.
12.7	2100M12206LS1	0047697 - VRYHEID PLAZA TAXI RANK TO DURBAN		
	GINGINDLOVU T TURN RIGHT IN UMGENI ROAD	TILL JOIN N2 PROCEED ALONG N2, PASS BALLITO THEN	CONTINUE A	IE ALONG R34, PASS MELMOTH JOINING R66, PASS ESHOWE, PASS LONG THE COAST THEN TURN LEFT INTO UMGENI ROAD AND W MARKET TURN INTO OLD FORT ROAD THEN TURN LEFT INTO
12.8	2100M12100HB1	0047698 - VRYHEID PLAZA TO PONGOLA		
	R69 THEN TURN	I LEFT INTO N2 AND PROCEED UNTIL REACHING PONG		CONTINUE ALONG R69, PASS LOUWSBURG, CONTINUE ALONG NK, AND RETURN.
12.9		IEY: SAME AS FORWARD. 0047699 - VRYHEID PLAZA TO PAULPIETTERSBURG.		
	FROM VRYHEID		URN LEFT IN	TO R69, TURN LEFT INTO P34/4, CONTINUE WITH THE SAME ROAD
	RETURN.			
	RIGHT INTO PAU	PLAZA TAXI RANK, INTO CHURCH STREET, TURN RIGH JLPIETTERSBURG TAXI RANK AND RETURN. IEY: SAME AS FORWARD JOURNEY.	IT INTO EMME	ET STREET, JOIN 183, CONTINUE WITH THE SAME ROAD AND TURN
12.10		0047700 - VRYHEID PLAZA TAXI RANK TO DUNDEE.		
		PLAZA TAXI RANK, TURN RIGHT INTO CHURCH STREE RN RIGHT INTO DUNDEE TAXI RANK AND RETURN.	T, CONTINUE	ALONG CHURCH STREET, JOIN 184 BECOMING R33, INTO AND
	RETURN JOURN	IEY: SAME AS FORWARD JOURNEY.		

		transport Department: Transport Province of KwaZulu-Natal	GAZETTE LGKZNG06-2022-MAY REGION: ALL			
12.11	2207J52207GY10	121010 - VRYHEID TO NQUTHU.				
		TAXI RANK INTO CHURCH STREET AND JOIN R34 WITH THE SAME ROAD AND TURN LEFT INTO NQ	CONTINUE WITH THE SAME ROAD AND TURN LEFT AT BLOOD RIVER INTO JTHU TAXI RANK.			
	TURN RIGHT INT		TURN LEFT INTO EAST STREET AND JOIN 184 CONTINUE WITH THE SAME ROAD AND EMONDLO AND CONTINUE PASS MONDLO AND TURN LEFT INTO 154 CONTINUE WITH			
	RETURN JOURN	EY SAME AS FORWARD JOURNEY.				
12.12	2207J52207EP10	121012 - VRYHEID TO NKANDLA.				
	BLOODRIVER,CO		DIN R84,CONTINUE WITH THE SAME ROAD AND TURN LEFT INTO P54 AT CONTINUE WITH THE SAME ROAD AND TURN RIGHT INTO FORT LUWIS,CONTINUE			
	RETURN JOURNEY: SAME AS FORWARD JOURNEY.					
12.13	2100M12100F510	0047694 - VRYHEID PLAZA TAXI RANK TO NEWCA	STLE.			
		TAXI RANK INTO CHURCH STREET,INTO R33 TUF IING ALLEN STREET, PROCEED INTO NEWCASTL	N RIGHT AT BLOOD RIVER, PASS UTRCHT, THEN TURN LEFT INTO R2 3 THEN TURN E TAXI RANK AND RETURN.			
	RETURN JOURN	EY: SAME AS FORWARD JOURNEY.				
12.14	KZN601NS10160	- VRYHEID TO ERMELO				
	PROCEED WITH TURN LEFT TO E	R33 AND TURN LEFT INTO N2, CONTINUE WITH N	RN LEFT INTO R69, TURN LEFT INTO P34/4 CONTINUE WITH PAULPIETERSBURGH 2 INTO PIET RETIEF, CONTINUE WITH N2 INTO ERMELO, VOORTREKKER (N2) AND THAT STREET AND TURN RIGHT, THEN TURN LEFT WITH SLUITER STREET, THEN INT			

	transport		GAZETTE	
9		Department: Transport		LGKZNG06-2022-MAY
4		Province of KwaZulu-Natal		REGION: ALL
1)	Application Nun	nber: APP0140118	2)	Gazette Number: LGKZNG06-2022-MAY
3)	Applicant: SM M ID NO. 70061354 Association: FC		4)	Applicant Address: P O BOX 148 UMBUMBULU
5)	Existing Licence ID NO. 67050954	e Holder: SM WANDA 460083	6)	4105 Existing Licence Holder Address: C 1407 FOLWENI ISIPINGO 4110
7)	Type of applicat	ion: NORMAL TRANSFER	8)	Operating Licence Number: LGKZN1103000926
9)	Vehicle Type: M		10)	1 X 15 (SEATED) + 0 (STANDING)
11)	Region: NINGIZ	MU 1		
12.1	FROM ISIPINGO MBHOKODWENI STATION, NKON	BRIDGE, DROPPING AND PICKING OF PASSENGERS GOING	TO FOL	O M85, PROCEED TOWARDS MALUKAZI TOWNSHIP. AFTER PASSING WENI, PASSING EMATSHENI AMHLOPHE, NSIMBINI, POLICE LICE STATION, TURN LEFT NDABEZITHA ROAD, INTO FOLWENI TAXI
12.2	2206PT2202JB00	0051019 - 2. FOLWENI TO JACOBS.		
	FROM FOLWENI TAXI RANK ON NDABEZITHA ROAD, PROCEED ALONG NDABEZITHA ROAD, TURN RIGHT M5, TURN LEFT TO OLD MAIN ROAD, INTO JEFFELS ROAD, INTO WILCOX ROAD, PASS TRADE CENTRE, TURN RIGHT TO PROSPECTON ROAD, TURN LEFT INTO M2, PASS DURBAN INTERNATIONAL AIRPORT, LEFT INTO INKOSI ALBERT LUTHULI HIGHWAY, TURN OFF MEREWENT, RIGHT DURANTA ROAD, TURN LEFT LANSDOWNE ROAD, RIGHT LEWICK ROAD, LEFT CHAMBERLAIN ROAD, TUFN LEFT BLUFF ROAD, TURN RIGHT BLAFOUR ROAD, PROCEED STRAIGHT THEN TURN LEFT INTO TEAKWOOD ROAD, INTO JACOBS ROAD, TURN AROUND AT THE M4 INTERCHANGE, BACK ALONG BALFOUR ROAD, RIGHT INTO QUALITY STREE LEFT M4 / INKOSI ALBERT LUTHULI HIGHWAY, LEFT N2, RIGHT PROSPECTON ROAD, LEFT CHAMBERLAIN, TURN STREET, INTO ISIPING TAXI RANK.			PECTON ROAD, TURN LEFT INTO №, PASS DURBAN F MEREWENT, RIGHT DURANTA ROAD, TURN LEFT LANSDOWNE N RIGHT BLAFOUR ROAD, PROCEED STRAIGHT THEN TURN LEFT NGE, BACK ALONG BALFOUR ROAD, RIGHT INTO QUALITY STREET,
12.3	2206PT2206MF0	0051020 - 3. FOLWENI TO PROSPECTON.		
	ROAD, TURN RIG	OVED TAXI RANK IN FOLWENI, PROCEED ALONG NDABEZITH GHT JEFFELS ROAD, INTO JOYNER ROAD, PASS TOYOTA CC D MAIN ROAD, RIGHT JADWAT STREET, TO AN APPROVED R.	MPANY	D, TURN RIGHT 105, PROCEED ALONG M35, LEFT INTO OLD MAIN , TURN LEFT TO THE AVENUE EAST, TURN RIGHT PROSPECTON ISIPINGO.
12.4	2206PT2209WC0	00051021 - 4. FOLWENI TO WINKELSPRUIT.		
	FROM FOLWENI TAXI RANK, PROCEED ALONG NDABEZITHA ROAD, RIGHT TO 165, LEFT OLD MAIN ROAD, TURN RIGHT JEFFELS ROAD, INTO JOYNER ROAD, TURN RIGHT INTO KINGSWAY, OVER MBHOKODWENI BRIDGE, PASS ATHLONE PARK, KINGSWAY HOSPITAL, PROCEED ALONG 102, PASS AMANZIMITOTI, WARNER BEACH, DOONSIDE, TURN AROUND AT THE WINKELSPRUIT TESTING CENTRE, ALONG 102, BECOMING KINGSWAY, INTO PROSPECTON ROAD, LEFT OLD MAIN ROAD, RIGHT JADWAT STREET INTO RANK.			
12.5	2206PT2209WC0	00051022 - 5. GOLOKODO RESERVE TO ISIPINGO		
	M35, PASSING A		NI POLI	RN RIGHT M5, PASSING MALUKAZI TOWNSHIP, PROCEED ALONG CE STATION, TURN LEFT GOLOKODO HIGHWAY, PASS GOLOKODO URCH, RETURN TO ISIPINGO RANK ON THE SAME ROUTE.
12.6	2206PT21004R0	0051023 - FOLWENI TO DURBAN		
	NATHANIEN HP RIGHT R102/PR0	SCHOOL, TURN RIGHT R603, LEFT M35, LEFT OLD MAIN ROA	D, INTO	DRE, ZAMAKAHLE STORE, CHARLES SABLEO HIGH SCHOOL, JEFFELS ROAD, INTO WILCOX ROAD, PASS TRADE CENTRE, T WARWICK AVENUE, INTO UNIVERSITY AVENUE AND PROCEED TC
	RETURN TRIP.			
	PARK STREET, I LEFT WILCOX R		DURBA TOWNS	T SYRINGA ROAD, LEFT BEREA ROAD, INTO WEST STREET, RIGHT N INTERNATIONAL AIRPORT, TURN RIGHT PROSPECTON ROAD, HIP, AFTER MBHOKODWENI BRIDGE, PICK AND DROP OFF

		transport Department: Transport Province of KwaZulu-Natal		GAZETTE LGKZNG06-2022-MAY REGION: ALL
1)	Application Nun	nber: APP0140119	2)	Gazette Number: LGKZNG06-2022-MAY
3)	Applicant: FT SI ID NO. 63021007 Association: NC	787088	4)	Applicant Address: MORNINGSIDE LOCATION WARD 4 IXOPO 3276
5)	Existing Licence ID NO. NOT APF	e Holder: NOT APPLICABLE ² LICABLE	6)	Existing Licence Holder Address: NOT APPLICABLE
7)	Type of applicat	ion: NEW OPERATING LICENCE	8)	Operating Licence Number: NOTAVAILABLE
9)	Vehicle Type: M	INIBUS	10)	1 X 15 (SEATED) + 0 (STANDING)
11)	Region: UMGUN	IGUNDLOVU		
12.1	SHOBA RESIDEI MORNINGSIDE I STRAIGHT TURN PROCEED STRA PROCEED STRA PROCEED TURN LEARNERS, PRO RIGHT TO JOIN	I RIGHT TÒ JOIN NORTHWAY ROAD PASS SOWETO STAD JIGHT AT MALUNGUZA RESIDENCE PICK-UP4 LEARNERS, JIGHT AT KHANYILE RESIDENCE PICK-UP1 LEARNER, PRO I RIGHT TO JOIN R56, PROCEED STRAIGHT TURN RIGHT DCEED STRAIGHT TURN LEFT TO JOIN R612, PROCEED S	RCLE DRIVI DIUM, PROC PROCEED SCEED STF TO JOIN SA TRAIGHT P DCEED STR	OL E AT MLAMBO RESIDENCE TO PICK-UP2 LEARNERS, PROCEED SEED STRAIGHT AT JONA RESINDENCE TO PICK-UB LEARNERS, STRAIGHT AT SHELEMBE RESIDENCE TO PICK-UP1 LEARNER, RAIGHT AT NTSHANGASE RESIDENCE TO PICK-UP2 LEARNERS, BELWENI ROAD AT MARIATHAL COMBINE SCHOOL AND DROR6 ASS CHRIST THE KING HOSPITAL, PROCEED STRAIGHT TURN AIGHT TURN LEFT TO JOIN MALEZULU DRIVE, PROCEED STRAIGHT

THEN GO BACK TO PARK THE VEHCILE AND WAIT FOR SCHOOL DEPARTURE AND USE SAME ROUTE IN THE AFTERNOON TO PICK UP ALL LEARNERS

		transport Department: Transport Province of KwaZulu-Natal		GAZETTE LGKZNG06-2022-MAY REGION: ALL
1)	Application Nun	ber: APP0140121	2)	Gazette Number: LGKZNG06-2022-MAY
3)	Applicant: SS Z/ ID NO. 93021353 Association: NC	21082	4)	Applicant Address: JOLIVET LOCATION HIGHFLATS 3306
5)	Existing Licence ID NO. NOT APP	∌ Holder: NOT APPLICABLE 'LICABLE	6)	Existing Licence Holder Address: NOT APPLICABLE
7)	Type of applicat	ion: NEW OPERATING LICENCE	8)	Operating Licence Number: NOTAVAILABLE
9)	Vehicle Type: M	NIBUS	10)	1 X 15 (SEATED) + 0 (STANDING)
11)	Region: UMGUN	IGUNDLOVU		
12.1	1 KZPRERC2866512 - SCHOLARS AND THEIR PERSONAL EFFECTS: NO.020568 WARD 7, JOLIVET LOCATION TO BREAMER PRIMARY SCHOOL JOLIVET LOCATION, WARD 7 HOUSE NO.020568 TURN RIGHT TO JOIN IMPUNGA, PROCEED STRAIGHT PASS DUBE TUCK SHOP, PROCEED STRAIGHT TURN RIGHT TO JOIN R612 PROCEED STRAIGHT TO JOIN MAKHUZA ROAD, PROCEED STRAIGHT AT BIYELA RESIDENCE PICK-UP2 LEARNERS, PROCEED STRAIGHT TO JOIN MASOMINI ROAD, PROCEED STRAIGHT AT NGIBA RESIDENCE PICK-UP1 LEARNER, PROCEED STRAIGHT AT NJILO RESIDENCE PICK-UP 1 LEARNER STRAIGHT AT SHEZI RESIDENCE PICK-UP3 LEARNERS, PROCEED STRAIGHT AT MKHIZE RESIDENCE PICK-UP2 LEARNERS, PROCEED STRAIGHT AT MZOLWENI RESIDENCE PICK-UP3 LEARNERS, PROCEED STRAIGHT AT MKHIZE RESIDENCE PICK-UP 3 LEARNERS, PROCEED STRAIGHT DESAI WHOLESALE, PROCEED STRAIGHT TURN RIGHT TO JOIN R612, PROCEED STRAIGHT PASS KENTERTON STORES, PROCEED STRAIGHT PASS KWAVUKEFILE STORE, PROCEED STRAIGHT PASS MBALULA SPORT GROUND, PROCEED STRAIGHT TURN LEFT TO JOIN D67, PROCEED STRAIGHT AT BREAMER PRIMARY SCHOOL DROP OF ALL LEARNERS.			

		transport		GAZETTE
- 9		Department:		LGKZNG06-2022-MAY
Ę		Transport Province of KwaZulu-Natal		REGION: ALL
1)	Application Nu	mber: APP0140124	2)	Gazette Number: LGKZNG06-2022-MAY
3)	Applicant: LP N ID NO. 7904066 Association: Th		4)	Applicant Address: PO BOX 244 HARDING
5)	Existing Licence ID NO. NOT APP	e Holder: NOT APPLICABLE PLICABLE	6)	4680 Existing Licence Holder Address: NOT APPLICABLE
7)	Type of applica	tion: NEW OPERATING LICENCE	8)	Operating Licence Number: LGKZN1003000652
7) 9)	Vehicle Type: M		0) 10)	1 X 14 (SEATED) + 0 (STANDING)
11)	Region: UGU-O		,	
12.1	22026D22026D0	0052013 - HARDING TAXI RANK TO WEZA SAWMILL.		
	STREET UNTIL	YOU APPROACH THE LIVINGSTONE / HAWKINS STREE NG N2 AND TURN LEFT (WEZA ROAD) INTO APPROVED	T INTERSECT	ACHING THE INTERSECTION, TURN LEFT INTO LIVINGSTONE ION; TURN RIGHT INTO HAWKINS STREET LEADING TO N2. I SAWMILL. OFFLOAD, LOAD AND RETURN ALONG THE FORWARD
12.2	22026D21004R1	0052004 - HARDING TAXI RANK TO DURBAN.		
	UNTIL APPROA AND TURN TO T ROAD, TURN RI (OFFLOAD & LO YOU JOIN SMIT	CHING LIVINGSTONE / HAWKINS STREET INTERSECTI THE RIGHT (EAST) PROCEED AND TURN LEFT INTO JO GHT TO OLD MAIN ROAD (TE HUIS), TURN RIGHT TO N JAD), (SWINTON ROAD), PROCEED TO N2 UNTL YOU J	on, turn Rig Yner Road, 1 Mobeni Road Ioin Smith St	G THE INTERSECTION, TURN LEFT INTO LIVINGSTONE STREET HT INTO HAWKINS STREET LEADING TO N. PROCEED ALONG N2 FURN LEFT INTO PROSPECTON ROAD, TURN RIGHT TO WILCOX JOIN HIMALAYAS ROAD (PENDLEBURY ROAD), TO RANK59A REET, WARWICK AVENUE, OLD DUTCH ROAD, CENTENARY UNTIL FIL YOU REACH RANK B. OFFLOAD, LOAD AND RETURN ALONG THE
12.3	22026D22026D0	0052007 - HARDING TAXI RANK TO IZINGOLWENI.		
	STREET UNTIL	YOU APPROACH THE LIVINGSTONE / HAWKINS STREE	T INTERSECT	REACHING THE INTERSECTION YOU TURN LEFT INTO LIVINGSTONE ION; TURN RIGHT INTO HAWKINS STREET LEADING TO N2. TO THE RIGHT INTO APPROVED TAXI RANK IN IZINGOLWENI.
12.4	22026D22068T1	0052008 - HARDING TAXI RANK TO PIETERMARITZBUR	RG.	
	APPROACHING LEFT (WEST) PF PIETERMARITZ	THE LIVINGSTONE / HAWKINS STREET INTERSECTION ROCEED UNTIL TURNING RIGHT TO R56. PROCEED AL	N AND TURN R ONG R56 AND URN LEFT INT(COMMERCIAL ROAD UNTIL JOINING LONGMARKET STREET INTO
		F AT MZIMKHULU, IXOPO AND RICHMOND.		
12.5		0052009 - HARDING TAXI RANK TO KOKSTAD.		
	STREET UNTIL	YOU APPROACH THE LIVINGSTONE / HAWKINS STREE	T INTERSECT	EACHING THE INTERSECTION, TURN LEFT INTO LIVINGSTONE ION TURN RIGHT INTO HAWKINS STREET LEADING TO №. IONED TAXI RANK IN KOKSTAD TAXI RANK OFFLOAD, LOAD AND
12.6	22026D22026D0	10052010 - HARDING TAXI RANK TO EGUGWINI.		
	STREET UNTIL ALONG N2 AND GUGWINI. OFFL	APPROACHING THE LIVINGSTONE / HAWKINS STREET TURN TO THE RIGHT, PROCEED UNTIL YOU TURN TO .OAD, LOAD AND RETURN ALONG THE FORWARD ROL	INTERSECTION THE LEFT TO	CHING THE INTERSECTION, TURN LEFT INTO LIVINGSTONE N; TURN RIGHT INTO HAWKINS STREET LEADING TO №. PROCEED UMZIMKULU ROAD AND PROCEED INTO APPROVED TAXI RANK IN SE.
12.7	22026D22026D0	0052014 - HARDING TAXI RANK TO KWA MBOTHO.		
	UNTIL APPROA	CHING THE LIVINGSTONE / HAWKINS STREET INTERS	ECTION, TURN	ACHING THE INTERSECTION TURN LEFT INTO LIVINGSTONE STREET I RIGHT INTO HAWKINS STREET LEADING TO N2. PROCEED ALONG IO. OFFLOAD, LOAD AND RETURN ALONG THE FORWARD ROUTE IN
12.8		0052016 - HARDING TAXI RANK TO NYUSWA.		
	STREET UNTIL	YOU APPROACH THE LIVINGSTONE / HAWKINS STREE	T INTERSECT	ACHING THE INTERSECTION, YOU TURN LEFT INTO LIVINGSTONE ION; TURN RIGHT INTO HAWKINS STREET LEADING TO N2. INK IN NYUSWA. OFFLOAD, LOAD AND RETURN ALONG THE
12.9	22026D22067A1	0052006 - HARDING TO PORT SHEPSTONE		
	UNTIL APPROA ALONG N2, TUR	CHING THE LIVINGSTONE / HAWKINS STREET INTERS	ECTION, AND	NG THE INTERSECTION, TURN LEFT INTO LIVINGSTONE STREET FURN RIGHT INTO HAWKINS STREET LEADING TO N2. PROCEED N PORT SHEPSTONE. OFFLOAD, LOAD AND RETURN ALONG THE
12.10	FROM APPROV STREET UNTIL ALONG N2 AND	APPROACHING THE LIVINGSTONE / HAWKINS STREET	INTERSECTIO	ACHING THE INTERSECTION, YOU TURN LEFT INTO LIVINGSTONE DN; TURN RIGHT INTO HAWKINS STREET LEADING TO N2. PROCEED WEZI (WEZA ROAD). OFFLOAD, LOAD AND RETURN ALONG THE

transport GAZETTE Department: LGKZNG06-2022-MAY Transport **REGION: ALL** Province of KwaZulu-Natal 12.11 22026D22026D00052015 - HARDING TO SANTOMBE FROM APPROVED TAXI RANK IN HARDING TURN LEFT TO FIELD STREET UPON REACHING THE INTERSECTION. TURN LEFT INTO LIVINGSTONE STREET UNTIL APPROACHING LIVINGSTONE / HAWKINS STREET INTERSECTION, TURN RIGHT INTO HAWKINS STREET LEADING TO 12. PROCEED ALONG N2 AND TURN RIGHT (EAST), PROCEED INTO APPROVED TAXI RANK IN SANTOMBE. OFFLOAD, LOAD AND RETURN ALONG THE FORWARD ROUTE IN REVERSE. 12.12 22026D22026D00052017 - HARDING TO RIETVLEI FROM APPROVED TAXI RANK IN HARDING TURN LEFT TO FIELD STREET UPON REACHING THE INTERSECTION, TURN LEFT INTO LIVINGSTONE STREET UNTIL APPROACHING THE LIVINGSTONE/HAWKINS STREET INTERSECTION; TURN RIGHT INTO HAWKINS STREET LEADING TO N2. PROCEED ALONG N2 AND TURN LEFT (WEZA) PROCEED UNTIL YOU JOIN P56 (MANUBER) AND TURN RIGHT AND PROCEED INTO APPROVED TAXI RANK IN RIETVLEI. OFFLOAD, LOAD AND RETURN ALONG THE FORWARD ROUTE IN REVERSE. 12.13 22026D22026D00052018 - HARDING TO NGUNJINI FROM APPROVED TAXI RANK IN HARDING TURN LEFT TO FIELD STREET UPON REACHING THE INTERSECTION, YOU TURN LEFT INTO LIVINGSTONE STREET UNTIL YOU APPROACH THE LIVINGSTONE / HAWKINS STREET INTERSECTION; TURN RIGHT INTO HAWKINS STREET LEADING TO № PROCEED ALONG № AND TURN LEFT AND PROCEED UNTIL YOU TURN TO THE RIGHT AT SINGISI ROAD AND PROCEED INTO APPROVED TAXI RANK IN NGUNGINI. OFFLOAD, LOAD AND RETURN ALONG THE FORWARD ROUTE IN REVERSE. 12.14 22026D22026D00052019 - HARDING TO KWA-GQIGQA FROM APPROVED TAXI RANK IN HARDING TURN LEFT TO FIELD STREET UPON REACHING THE INTERSECTION, LEFT INTO LIVINGSTONE STREET UNTIL APPROACHING THE LIVINGSTONE / HAWKINS STREET INTERSECTION, TURN RIGHT INTO HAWKINS STREET LEADING TO N2. AT HAWKINS STREET TURN LEFT AND PROCEED ALONG BIZANA ROAD UNTIL YOU TURN TO THE LEFT TO KWA-GQIGQA ROAD B27 AND PROCEED INTO APPROVED TAXI RANK. OFFLOAD, LOAD AND RETURN ALONG THE FORWARD ROUTE IN REVERSE. 12.15 22026D22026D00052020 - HARDING TO KWAMACHI FROM APPROVED TAXI RANK IN HARDING TURN TO FIELD STREET UPON REACHING THE LIVINGSTONE / FIELD STREET INTERSECTION, YOU TURN LEFT INTO LIVINGSTONE STREET UNTIL YOU APPROACH THE LIVINGSTONE / HAWKINS STREET YOU TURN TO THE LEFT AND PROCEED WITH BIZANA ROAD UNTIL YOU TURN TO THE LEFT TO KWAMACHI ROAD F58 AND PROCEED INTO APPROVED TAXI RANK. OFFLOAD, LOAD AND RETURN ALONG THE FORWARD ROUTE IN REVERSE. 12.16 22026D22026D00052011 - HARDING TO KWA-JALI FROM APPROVED TAXI RANK IN HARDING TURN LEFT TO FIELD STREET UPON REACHING THE INTERSECTION, TURN LEFT INTO LIVINGSTONE STREET UNTIL APPROACHING THE LIVINGSTONE / HAWKINS STREET INTERSECTION; AND TURN RIGHT INTO HAWKINS STREET LEADING TO NO. PROCEED ALONG N2 AND TURN LEFT (WEST), PROCEED UNTIL TURNING TO THE LEFT (WEZA ROAD), PROCEED AGAIN INTO APPROVED TAXI RANK IN KWA-JALI (D862). OFFLOAD, LOAD AND RETURN ALONG THE FORWARD ROUTE IN REVERSE.

	transport Department: Transport Province of KwaZulu-Natal		GAZETTE LGKZNG06-2022-MAY REGION: ALL
1)	Application Number: APP0140125	2)	Gazette Number: LGKZNG06-2022-MAY
3)	Applicant: SV NGUBANE ID NO. 5308215352081 Association: NOT AVAILABLE	4)	Applicant Address: OFAFA LOCATION WARD 2 IXOPO 3276
5)	Existing Licence Holder: NOT APPLICABLE ID NO. NOT APPLICABLE	6)	Existing Licence Holder Address: NOT APPLICABLE
7)	Type of application: NEW OPERATING LICENCE	8)	Operating Licence Number: NOTAVAILABLE
9)	Vehicle Type: MINIBUS	10)	1 X 15 (SEATED) + 0 (STANDING)
11)	Region: UMGUNGUNDLOVU		
12.1		BINED SCHOOL IN NDLOVU ROAD, PI -UP2 LEARNERS, PR NER, PROCEED STR/ MINI RESIDENCE PIC TO JOIN MAKHOLW	OCEED STRAIGHT AT NDLOVU RESIDENCE PICK-UP1 LERNER, AIGHT TURN LEFT TO JOIN D64, PROCEED STRAIGHT AT BHENGU K-UP1 LEARNER, PROCEED STRAIGHT TURN LEFT TO JOIN LEFT ENI ROAD, PROCEED STRAIGHT TURN RIGHT TO JOIN D'4,

		transport Department: Transport Province of KwaZulu-Natal		GAZETTE LGKZNG06-2022-MAY REGION: ALL
1)	Application Nun	nber: APP0140126	2)	Gazette Number: LGKZNG06-2022-MAY
3)	Applicant: XV M ID NO. 82121559 Association: NC	42082	4)	Applicant Address: SPRING VALLEY LOCATION HIGHFLATS 3306
5)	Existing Licence ID NO. NOT APF	• Holder: NOT APPLICABLE LICABLE	6)	Existing Licence Holder Address: NOT APPLICABLE
7)	Type of applicat	ion: NEW OPERATING LICENCE	8)	Operating Licence Number: NOTAVAILABLE
9)	Vehicle Type: M	NIBUS	10)	1 X 15 (SEATED) + 0 (STANDING)
11)	Region: UMGUN	IGUNDLOVU		
12.1	MHLONGO RESI SPRINGVALLEY LEARNER, PROC PROCEED AT DI LEARNER PROC STRAIGHT PASS RESIDENCE TO RESIDENCE TO	SEED STRAIGHT AT DLAMINI RESIDÈNCE PICK-UP1 LE/ AMINI RESIDENCE PICK-UP1 LEARNER, PROCEED STF EED, STRAIGHT AT ZONDI RESIDENCE PICK-UP1 LEAR ROMAN CATHOLIC CHURCH, PROCEED STRAIGHT AT PICK-UP2 LEARNERS, PROCEED STRAIGHT AT MADON PICK-UP2 LEARNERS, PROCEED STRAIGHT AT MADON	OIN D340 ROA ARNER, PROC RAIGHT PASS RNER PROCEE SHEZI RESID NDA RESIDEN NDO RESIDEN	D PROCEED STRAIGHT AT NGCOBO RESIDENCE PICK-UP1 EED STRAIGHT AT SHANGE RESIDENCE PICK-UP1 LEARNER, JILI STORE, PROCEED STRAIGHT AT LATHA RESIDENCE PICK-UP1 ED AT MKHIZE RESIDENCE PICK-UP3 LEARNERS PROCEED, ENCE PICK-UP1 LEARNER PROCEED STRAIGHT AT DLAMINI CE TO PICK-UP1 LEARNER PROCEED, STRAIGHT AT MHLONGO CE TO PICK-UP1 LEARNER, PROCEED STRAIGHT PASS THULESHE T AT DOWDLE PRIMARY SCHOOL DROP OF ALL LEARNERS.

		transport Department: Transport Province of KwaZulu-Natal		GAZETTE LGKZNG06-2022-MAY REGION: ALL
1)	Application Num	ber: APP0140163	2)	Gazette Number: LGKZNG06-2022-MAY
3)	Applicant: B DU ID NO. 75040853 Association: NC	17083	4)	Applicant Address: 60 MCARTHUR STREET, 41 WELTERVEDE DURBAN 4001
5)	Existing Licence ID NO. NOT APP	e Holder: NOT APPLICABLE LICABLE	6)	Existing Licence Holder Address: NOT APPLICABLE
7)	Type of applicat	ion: NEW OPERATING LICENCE	8)	Operating Licence Number: NOTAVAILABLE
9)	Vehicle Type: MI	NIBUS	10)	1 X 15 (SEATED) + 0 (STANDING)
11)	Region: UGU-O	GWINI		
12.1	NEXT TO MAKH I LEAVE HOME A AWANDE NGOBË COME BACK TO PROCEED ON M LUBANZI JULA, T LUTHANDO SHO DURBAN, AT SEZ LIHLE MJWAHA, SPHESIHLE MAF PENNINGTON PI AT 14.15PM WHE LIHLE NJAKAZI, AT 14.30PM SCH LIHLE NJAKAZI, AT 14.30PM SCH ILLOVO SUGAR- HIBBERDENE O MPISANE, PROC TO G-SPOT STO SPHESIHLE MAF	SES THEN PROCEED TO L2501 TURN LEFT TO PICK L2501, PROCEED ON MAIN ROAD AT BANGBIZO, I AIN ROAD NEXT TO WATER OFFICES, I PICK-UP AP- HANDO ZINDELA, I THEN PROCEED ON MAIN ROAD ZI AND PROCEED ON MAIN ROAD AT KWANDLOVU (ZELA OFF RAMP AT T-JUNCTION I TURN RIGHT, ANO ASIPHE MZINDLE AT SEZELA SCHOOL ATT:20AM I DI UZE, LUBANZI JULA, THANDO ZINDLELA LIHLE NJAK RIMARY SCHOOL. N SCHOOL IS DISMISSED AT PENNINGTON SCHOOL THANDO ZINDELA, LUBANZI JULA, SPHESIHLE MAFU OOL IS DISMISSED AT SEZELA SCHOOL I PICK-UP A MILL I TURN RIGHT TO MAIN ROAD AT T-JUNCTION I F RAMP I TAKE LEFT AT T-JUNCTION I TURN RIGHT EED ON MAIN ROAD AT MATHULINI STORE I DROP-O UZE, PROCEED AT BANGIBIZO TURN LEFT DROP-O ROP OFF SENZO DLADLA, LIHLE MJWAHA, LUBANZ	-UP SENZO DLA URN RIGHT ANI ILE MAFUZE, SF AT MATHULINI S CHURCH TO PICI THER RIGHT TC ROP OFF NKAZI (AZI, APHILE SHO I PICK-UP NALE SE, APHILE MAF LWANDE NGOBE TURN LEFT AG TO ISIPOFU MA DFF LIHLE NJAK, ROCED ON MA FF NALEDI ZULU	DISIPHOFU, ON D2191 I TURN LEFT TO PICK-UP NKAZI MZINDLE, DLA, LIHLE MJWAHA, KUBANZI MJWANA AND TURN IN THE YARD, PICK-UP NALEDI ZULU, ASIPHE MZINDLE AT LOVE LIFE CENTRE, PICK-UP NALEDI ZULU, ASIPHE MZINDLE AT LOVE LIFE CENTRE, PHESIHLE MAFUZE AND PROCEED NEXT TO G.SPOT TO PICK-UP STORE TURN RIGHT TO PICK-UP LIHLE NJAKAZI, APHILE SHOZ, K-UP MINENHLE MPISANE AND THEN PROCEED AND TURN TO 10 SEZELA SCHOOL AT/05AM I DROP OFF ALWANDE NGOBESE, MZINDLE SENZO DLADLA, LUBANZI MJWAHA, APHILE MAFUNZE, DZI, LUTHANDO SHOZI, MINENHLE MPISANE, NALEDI ZULU AT EDI ZULU, MINENHLE MPISANE, LUTHANDO SHOZI, APHILE SHOZI, FUZE LUBANZI MJWAHA, SENZO DLADLA, NKAZI MZINDLE. SSE, LIHLE MJWAHA, ASIPHE MZINDLE, ON THE CROSS ROAD FRON AIN TO 10 PORT SHEPSTONE, PROCEED ON FREEWAY AT IN ROAD AT KWANDLOVU CHURCH I DROP-OFF MINENHLE AZI, APHILE SHOZI, LUTHANDO SHOZI, PROCEED ON MAIN ROAD IN ROAD NEXT TO WATER OFFICES I DROP-OFF APHILE MAFUZE, ASIPHE WZINDLE TO VATER OFFICES I DROP-OFF APHILE MAFUZE, ASIPHE MZINDLE I LOVE LIFE CENTRE, PROCEED ON SODAD CEED TO DROP-OFF NKAZI MZINDLE, ALWANDE NGOBESE ON

		transport Department: Transport Province of KwaZulu-Natal		GAZETTE LGKZNG06-2022-MAY REGION: ALL
1)	Application Nun	nber: APP0140164	2)	Gazette Number: LGKZNG06-2022-MAY
3)	Applicant: B DU ID NO. 75040853 Association: NC	317083	4)	Applicant Address: 60 MCARTHUR STREET, 41 WELTERVEDE DURBAN 4001
5)	Existing Licence ID NO. NOT APF	e Holder: NOT APPLICABLE ² LICABLE	6)	Existing Licence Holder Address: NOT APPLICABLE
7)	Type of applicat	ion: NEW OPERATING LICENCE	8)	Operating Licence Number: NOTAVAILABLE
9)	Vehicle Type: M	INIBUS	10)	1 X 15 (SEATED) + 0 (STANDING)
11)	Region: UGU-O	GWINI		
12.1	SIBHEKULWAND I LEAVE HOME A SCHOOL, I TURN PICK-UP WANDI THE MFAZAZANI TURN LEFT INTC AND PICK-UP MI NGUSE, OLUHLE ALONG AND TUU ANOTHER RIGH APPROXIMATEL AT 14:15 SCHOO ILLOVO SUGAR- AND JOIN THE N ISIPOFU MAIN R OFF THREE SCF SCHORARS, MB OFF SENZEKA M WESLEY CHURC INTO NGCOBO F	I LEFT AND CONTINUE ALONG THE MAIN ROAD D59 AND LE NGCOBO, OLUHLE NGCOBO AND PHILASANDE NGCO E MAIN ROAD D59 TO MAJOKA HOUSEHOLD WHERE I PI D MBUTHO GATE WHERE I PICK-UP SENZEKA MBUTHO, I BALI DLAMUKA, GADAFI DLAMUKA AND MFUNDO DLAMIF BALI DLAMUKA, GADAFI DLAMUKA AND MFUNDO DLAMIF TAND CONTINUE ON NE NORTH, I CONTINUE ON THE N2 ANI AND CONTINUE ON ILLOVO SUGAR-CANE MILL ROAD I Y07:10 AM, I DROP THE SCHOLARS AT PENNINGTON PR IL DISMISSES AND I PICK-UP ALL THE SCHOLARS TO CO CANE MILL ROAD AND PROCEED STRAIGHT UNTIL I RE/ I2 SOUTH, I DRIVE ALONG THE N2 SOUTH UNTIL I EXIT A OAD, I DRIVE PAST GOBHELA SCHOOL AND TAKE RIGH TOLARS, NALEDI NGUSE, OLUHLE NGUSE AND SISIPHO ALI DLAMUKA, GADAFI DLAMUKA AND MFUNDO DLAMIN IBUTHO, OLWETHU MIYA AND SIPHILE MBUTHO, I TURN INTO MAJOKA HOUSEHOLD AND DRO-OFF LUYAND/	MFAZAZAN GO UNDER BBO FROM T CK-UP LUYA OLWETHU M VI, I THEN C' E ISIPOFU M I THEN C' UNTIL I TUR IMARY SCH NVEY THEM ACH THE T-J T THE HIBBI NGUSE, I CC N MBUTH A MAJOKA, I T THREE SC	IE TO PICK-UP SCHOLARS AND THEN TO PENNINGTON PRIMARY R THE BRIDGE, I PROCEED TO NGCOBO HOMESTEAD WHERE I THE GATE, I THEN PROCEED TO WARDS WESLEY CHURCH ALONG NDA MAJOKA, I THEN CONTINUE ALONG THE MAIN ROAD, IS9 AND MIYA AND SIPHILE MBUTHO, I THEN PROCEED TO DLAMUKA HOUSE ONTINUE ON D59 TO NGUSE HOUSE WHERE I PICK-UP NALEDI MAIN ROAD NEAR GOBHELA SCHOOL AND TURN LEFT, I DRIVE 'ELA OFF-RAMP AND TURN RIGHT AT THE T-JUNCTION AGAIN TAKE N RIGHT INTO PENNINGTON PRIMARY SCHOOL, AT IOOL. M BACK HOME. AFTER PICKING THEM UP, I TURN LEFT AND JOIN THI JUNCTION WHERE BY I TURN LEFT AND LEFT AGAIN INTO THE RAMF ERDENE OFF-RAMP AND AT THE T-JUNCTION TURN RIGHT INTO MFAZZADAR ROAD AND DRIVE TO NGUSE HOUSE WHERE I DROP- DNTINUE ALONG D59 TO DLAMUKA HOUSE AND DROP-OFF THREE JE ALONG D59 AND TURN RIGHT INTO MBUTHO GATE AND DROP- O YARD THEN LEFT INTO IS AGAIN, I PROCEED ON D59 NEAR I REVERSE BACK INTO THE MAIN ROAD AND CONTINUE ON IS9 CHOLARS WANDILE NGCOBO, OLUHLE NGCOBO AND PHILASANDE

	transport Department: Transport Province of KwaZulu-Na	tal	LC	GAZETTE GKZNG06-2022-MAY EGION: ALL
1)	Application Number: APP0140165	2)	Gazette Number: LG	KZNG06-2022-MAY
,	Applicant: MSIZI PATRICK MALULEKA ID NO. 6108145510082 Association: MTWALUME TAXI ASSOCIATION	4)	Applicant Address: PO BOX 35219 HIBBERDENE 4220	
	Existing Licence Holder: NOT APPLICABLE ID NO. NOT APPLICABLE	6)	Existing Licence Ho NOT APPLICABLE	lder Address:
7)	Type of application: NEW OPERATING LICENCE	8)	Operating Licence	umber: NOTAVAILABLE
9)	Vehicle Type: MINIBUS	10)	1 X 15 (SEATED) + 0	(STANDING)
11)	Region: UGU-OGWINI			
12.1	22064C21004R10049099 - MTWALUME TO DURBAN	METRO		
	FROM MTWALUME TAXI RANK, TURTON, ALONG ISIPOFU ROAD UP TO THE N2 ALONG THE N2, INTO M4 (ALBERT LUTHULI FREEWAY), LEFT INTO MOORE ROAD OFF-RAMP, RIGHT INTO WARWICK AVENUE, LEFT INTO ETNA LANE AND PROCEED TO AN APPROVED TAXI RANK AT THE CORNER OF CANONGATE ROAD AND WARWICK AVENUE AND RETURN AS PERI.1.			
	FROM AN APPROVED TAXI RANK AT THE CORNER STREET, RIGHT INTO MARKET ROAD, LEFT INTO M DESCRIBED IN 1, TO THE MTWALUME TAXI RANK.			
12.2	2206LS22066V10047685 - MTWALUME TO UMZINTO			
	FROM MTWALUME ALONG OLD MAIN ROAD UMZIN IFAFA BEACH N084 DROP AND PICK UP BACK TO N UMZINTO, RIGHT TURN INTO UMZINTO ALONG LEF	2 FREEWAY ALONG LEFT TURN	I INTO PARK RYNIE UMZIN	
	-OR-			
	FROM MTWALUME TAXI RANK LEFT TURN INTO UM RIGHT INTO UMZINTO MAIN ROAD ALONG RIGHT TI SCOTTBURGH HOSPITAL RIGHT TURN INTO SCOTT DROP OFF RENISHAW STATION BACK TO UMZINTO	JRN INTO UMZINTO TAXI RANK BURGH HOSPITAL RIGHT TURN	OR RIGHT TURN INTO PA	RK RYNIE OLD MAIN ROAD ALONG
	RETURN JOURNEY ALONG MAIN ROAD UMZINTO LEFT TURN INTO PAF BACK INTO N2 FREEWAY LEFT TURN INTO UMZUMI RIGHT TURN INTO MTWALUME TAXI RANK.			
	-OR-			
	RETURN FROM UMZINTO TAXI RANK ALONG MAIN I RANK.		RDENE OLD MAIN ROAD A	LONG RIGHT TURNS MTWALUME TAXI
12.3	2206LS22067A10047684 - MTWALUME TO PORT SHE	PSTONE		
	1.2 FROM MTWALUME TAXI RANK, ALONG OLD MAI DROP AND PICK UP THEN TURN LEFT INTO PORT S STREET ALONG LEFT TURN INTO REYNOLD STREE TAXI RANK.	HEPSTONE OLD MAIN ROAD AL	ONG RIGHT TURN INTO E	AISLY STREET RIGHT TURN INTO CONNOR
	-OR-			
	ALONG OLD MAIN ROAD, RIGHT TURN INTO ANGLIC PORT SHEPSTONE TAXI RANK OR ALONG MARBUR			

X	× 100 140			
		transport		GAZETTE
- 9		Department:		LGKZNG06-2022-MAY
-	STORE STORE	Transport Province of KwaZulu-Natal		REGION: ALL
1)	Application Nur	nber: APP0140170	2)	Gazette Number: LGKZNG06-2022-MAY
3)	Applicant: SN M		2) 4)	Applicant Address:
0,	ID NO. 9101080		-,	476 MTHOMBOTHI ROAD IMBALI STAGE ONE PIETERMARITZBURG 3201
5)	Existing Licenc ID NO. 8109175	e Holder: SFL MOLETSANE 389080	6)	Existing Licence Holder Address: P.O.BOX 17743 IMBALI, PMBURG KWAZULU-NATAL KWA-ZULU NATAL 3200
7)	Type of applica LICENCE	tion: DECEASED TRANSFER AND NEW OPERATING	8)	Operating Licence Number: LGKZN0403001279
9) 11)	Vehicle Type: M Region: UMGUN		10)	1 X 9-16 (SEATED) + 0 (STANDING)
12.1	22069J22068T00	0049205 - IMBALI 1 & 2 (VIA MBABAZANE ROAD) TO SLATTER	STREET	
		N MATHUNGA ROAD TERMINUS (KPE0002) TO SLATTER STRI MOSES MABHIDA (EDENDALE), LONGMARKET (LANGALIBALE		I TERMINAL (KP@023) ROUTE : MATHUNGA, MBABAZANE, NCEMA, TIEF, PIETERMARITZ, SLATTER
	OUTBOUND: FROM (ORIGIN): SLATTER STREET TAXI TERMINAL (KP@023) TO (DESTINATION) : MATHUNGA ROAD TERMINUS (KP@002) ROUTE: PIETERMARITZ, PINE, MOSES MABHIDA (EDENDALE) SUTHERLAND, NCEMA, MBABAZANE, MATHUNGA			
		ROUTES INBOUND A. MATHUNGA, MBABAZANE, NCEMA, SUF IGALIBALELE (LONGMARKET, RETIEF, PIETERMARITZ	RTHERLA	AND, EDENDALE, NEWPORT, PALFRAM, BUNTINE, NEWPORT,
		PIETERMARITZ, WEST STREET BUS/TAXI STATION, WEST, L NCEMA, MBABAZANE, MATHUNGA.	.00P, EI	DENDALE, NEWPORT, BUNTINE, PALFRAMAN, EDENDALE
12.2	22069J22069J00	049511 - CHARTER SERVICE		
	FROM IMBALI TA ROUTE.	AXI RANK TO POINTS WITHIN THE PROVINCE OF KWAZULU-	NATAL C	NLY. NO PICKING UP OR SETTING DOWN OF PASSENGERS EN
12.3	22069J22069J00	051757 - IMBALI 1&2 (VIA HLOKOHLOKO ROAD) TO SLATTER	STREE	ГРМВ
	MBHELEMBHEL	GA, HLOKOHLOKO, SIGWACA, HLAKANYATHINKWAZI, NTEN(E, NOGWAJA, MPUNZI, NXALA, WILLOFONTEIN, F.J.SITHOLE ALELE), RETIEF, PIETERMARITZ, SLATTER		'ANE, NQIMFI, THENDELE, NKOMBE, NKWAZI, MPALA, SINKWAZI, RLAND, MOSES MABHIDA(EDENDALE), LONGMARKET
				AND, F.J.SITHOLE, WILLOFONTEIN, NXALA, MPUNZI, NOGWAJA, E, NTENGU, NKWAZI, HLALANYATHI, SIGWACA, HLOKOHLOKO,
	ALTERNATIVE ROUTE MATHUNGA, HLOKOHLOKO, SIGWACA, HLAKANYATHINKWAZI, NTENGU, NTIYANE, NQOMFI, THENDELEKHOMBE, NKWAZI, MPALA, SINKWAZI, MBHELEMBHELE, NOGWAJAMPUNZI, NXALA, NKONKA, WILLOWFONTEIN, F.J.SITHOLE, SUTHERLAND, MOSES MABHIDA(EDENDALE), LONG MARKET (LANGALIBALELE), RETIEF, PIETERMARITZ, SLATTER			
	INBOUND OUTE PIETERMARITZ, MBHELEMBHEL MATHUNGA	PINE, MOSES MABHIDA(EDENDALE) SUTHERLAND, F.J.SITH	IOLE, WI I, NTIYA	LLOWFONTEIN, NKONKA, NXALA, MPUNZI, NOGWAJA, NE, NTENGU, NKAZI, HLALANYATHI, SIGWACA, HLOKOHLOKO,
	FROM C19, C9,	CALUZA, MR7, MOSES MABHIDA (EDENDALE), LANGALIBALE	LE (LON	GMARKET STREET), BOSHOFF STREET
	OUTBOUND: PIE	ETERMARITZ STREET, PINE STREET, EDENDALE, MR7, CALU	ZA, C9, 0	C19
	CALUZA, MR7, M CHURCH STREE	CALUZA, MR7, MOSES MABHIDA (EDENDALE), LANGALIBALE MOSES MABHIDA (EDENDALE), LANGALIBALELE (LONGMARK	ET STR	GMARKET STREET), RETIEF STREET, CHURCH STREET C19, C9, EET), RETIEF STREET, PIETERMARITZ STREET, BOURKE STREET, ALELE (LONGMARKET STREET), RETIEF STREET, PIETERMARITZ
		ETERMARITZ STREET, WEST STREET BUS / TAXI STATION, W 9. PIETERMARITZ STREET, WEST STREET BUS / TAXI STATI		REET, JABU NDLOVU STREET, MOSES MABHIDA (EDENDALE), MR

		transport Department: Transport Province of KwaZulu-Natal	GAZETTE LGKZNG06-2022-MAY REGION: ALL
12.4	22069J20018300	0049204 - IMBALI 1&2 (VIA FJ. SITHOLE OR MTHOMBOTHI)	TO SLATTER STREET PMB
	MATHUNGA RO	AD TERMINUS (KPE0002) SLATTER STREET TAXI TERMIN	AL(KP00023).
	FROM MATHUN SLATTER	GA, SINKWAZI,F.J.SITHOLE, SUTHERLAND, MOSES MABH	IDA(EDENDALE),LONGMARKET, (LANGALIBALELE), RETIEF, PIETERMARITZ,
	OUTBOUND: SL	ATTER STREET TAXI TERMINAL (KP@023) TO MATHUNG	ROAD TERMINAS (KPE0002)
	FROM SLATTER	STREET, PIETERMARITZ, PINE, MOSES MABHIDA EDEN	ALE, SUTHERLANDS, F.J.SITHOLE, SINKWAZI, MATHUNGA.
	ALTERNATIVE F	ROUTE	
	INBOUND.		
		SINKWAZI, MBHELEBHELE,SIKALE,MTHOMBOTHI,SIBHUE), RETIEF, PIETERMARITZ	HU, SURTHERLAND, NOSES MABHUDA (EDENDALE), LANGALIBALELE
	OUTBOUND:		
	A.1. PIETERMAR	RITZ, WEST STREET BUS/TAXI STATION, WEST, LOOP, ED	ENDALE, SUTHERLAND, F.J.SITHOLE, SINKWAZI, MATHUNGA.
	A.2. PIETERMAR	RITZ, WEST STREET BUS/TAXI, STATION, WEST, BURGER	EDENDALE,SUTHERLAND, F.J.SITHOLE,SINKWAZI,MATHUNGA.
	A.3. PIETERMAR MATHUNGA.	RITZ, WEST STREET BUS/TAXI STATION, WEST, PRINCE A	LFRED, CAMPDRIFT, EDENDALE, SUTHERLAND, F.J.SITHOLE, SINKWAZI,
		RITZ, WEST STREET BUS/TAXI STATION STATION, WEST, E, SINKWAZI, MATHUNGA.	LOOP, EDENDALE, SUTHERLAND, SIBHUBHU, MTHOMBOTHI, SIKALE,
		RITZ,WEST STREET BUS/TAXISTATION,WEST,BURGER,E SIBHUBHU,MTHOMBOTHI,SIKALE,MBHELEMBHELE,SIKWA	

B.3. PIETERMARITZ, WEST STREETBUS/TAXI STATION, WEST, PRINCE ALFRED, CAMPDRIFT, EDENDALE, SUTHERLAND, SIBHUBHU, MTHOMBOTHI, SIKALE, MBHELEMBHELE, SNKWAZI, MATHUNGA.

		transport		GAZETTE
		Department:		LGKZNG06-2022-MAY
4		Transport Province of KwaZulu-Natal		REGION: ALL
	Application Num	nber: APP0140176		Gazette Number: LGKZNG06-2022-MAY
1	Application Null Applicant: SB C		2) 4)	Applicant Address:
·	ID NO. 72072554 Association: IN/	160085 ANDA-CROSSROADS TAXI ASSOCIATION	,	70 EDENDERRY RD AVOCA HILLS 4068
	Existing Licence ID NO. NOT APF	Holder: NOT APPLICABLE	6)	Existing Licence Holder Address: NOT APPLICABLE
7)	Type of applicat	ion: NEW OPERATING LICENCE	8)	Operating Licence Number: NOTAVAILABLE
	Vehicle Type: M	NIBUS	10)	1 X 14 (SEATED) + 0 (STANDING)
,	Region: GREAT			
12.1	FROM EMTSHEE	10181490 - INANDA TO BRIDGE CITY 3HENI TAXI RANK ALONG 1025 TURN RIGHT TO DAL UP PASSENGERS BACK TO RAILWAY ROAD RIGHT	MENY ROAD, LEF TO DLMENY ROA	T TO RAILWAY ROAD,LEFT TO RAILWAY ROAD TO BRIDGE CITY OFF AD TAKE LEFT TO 1025 BACK TO EMTSHEBHENI TAXI RANK.
12.2	EMTSHEBHENI MALANDELA RO R102, TURN RIG AT THE RANK AI AND RETURN B/ RIGHT INTO M25	AD, INTO HANSLET ROAD, RIGHT ABERDARE DRIV HT PHOENIX HIGHWAY, LEFT R102, RIGHT INANDA ND PROCEED ON IRELAND STREET, RIGHT INANDA CK ON THE SAME ROUTE TO VERULAM TAXI RAN	TONGAAT TAXI R /E, RIGHT PHOEN ROAD, LEFT IREL A, RIGHT RI02, LEI K PROCEED ALOI NIX HIGHWAY, LE	ANK PROCEED ALONG NTOKOZO ROAD, RIGHT MUSA ROAD, RIGHT IX HIGHWAY, PASS MAHATMA GHANDI MEMORIAL HOSPITAL LEFT AND STREET, DROP OFF AT VERULAM TAXI RANK, TURN AROUND FT INTO MARKET LANE AND PROCEED TO TONGAAT TAXI RANK VG NTOKOZO ROAD, RIGHT MUSA ROAD, RIGHT MALANDELA ROAD FT INTO RIO2, RIGHT INANDA ROAD, LEFT TURN IRELAND STREET
12.3	FROM EMTSHEE ROUTE. FROM E	0054665 - EMTSHEBENI TO MOLWENI VIA EMEPHIN HENI TAXI RANK ON M25, STRAIGHT TO P138, LEF MTSHEBHENI TAXI RANK M25, STRAIGHT TO P138 CCK ON THE SAME ROUTE.	T DALMEY MAIN F	USE COAD UNTIL EMEPHINI DAM AND RETURN BACK ON THE SAME INTERSECTION P138 AND MOLWENI ROAD AT GWALAS HOUSE
12.4		0054647 - EMTSHEBHENI TO KWA-MASHU CROSSR BENI TAXI, RIGHT ALONG M25, RIGHT MALANDELA		CROSSROADS TAXI RANK.
12.5	2206OA2206S90 FROM: EMTSHE	0054662 - EMTSHEBHENI TO KWA-MASHU MENS H	OSTEL GHT TO MALANDI	ELA ROAD, LEFT INTO MUSA ROAD, LEFT INTO JABULA ROAD AND
12.6	220BGR220BGR	00194094 - EMTSHEBHENI PICK UP POINTS.		
	PICK UP POINT	ONE.		
	BHEKUZULU RO	AD, JOIN P138, TURN RIGHT TO M25 AND BACK EM		ULU ROAD, PROCEED TO NAMIBIA FROM NAMIBIA BACK TO RANK.
	PICK UP POINT			
	FROM EMTSHEBHENI TAXI RANK ON M25,STRAIGHT TO P138, LEFT TO DALMENY MAIN ROAD UNTIL EMEPHINI DAM, FROM EMEPHINI DAM BAC DALMENY MAIN ROAD TURN RIGHT TO P138 JOIN M25 BACK TO EMTSHEBHENI TAXI RANK.			
	PICK UP POINT			
	TO P138 JOIN M	25 BACK TO EMTSHEBHENI TAXI RANK.	NING AT THE INTE	ERSECTION P138 AND MOLWENI ROAD AT GWALA'S HOUSE BACK
12.7		00194096 - EMTSHEBHENI TO EMTSHEBHENI		
		RIGHT M27, LEFT M25 AND RIGHT INTO EMTSHEBH		AMED ROAD, PASS OLD POST OFFICE UNTIL GOGO VUMA STORE,
	PICK UP POINT	TWO.		
	FROM EMTSHEE M25 BACK TO EI		AD TO CONGO A	ND RETURN BACK UNNAMED ROAD TURN RIGHT TO M27 RIGHT TO
	PICK UP POINT	THREE.		
		3HENI TAXI RANK ON M25, RIGHT TO M27, LEFT ON 5 BACK TO EMTSHEBHENI TAXI RANK.	UNNAMED ROAD	UNTIL NYONITHWELENYE AND RETURN TO UNNAMED ROAD BACK
	PICK UP POINT	FOUR.		
				E EXTENSION, PASS MBONAMBI GENERAL DEALER UNTIL SS R, LEFT TO M27 JOIN M25 BACK TO EMTSHEBHENI TAXI RANK.
	PICK UP POINT	FIVE.		
	FROM EMTSHEE		EED TO ETAFULE	NI/ EKUKHANYENI AND RETURN BACK TO M27 JOIN M25 BACK TO
	PICK UP POINT	SIX.		
		3HENI TAXI RANK ON M25,RIGHT INTO M27, TURN F AZI JOIN UNNAMED ROAD LEFT TO M27 JOIN M25 F		NAMED ROAD BETWEEN SS STORE & NGOQOKAZI,RETURN BACK ENI RANK.

		transport Department: Transport	GAZETTE LGKZNG06-2022-MAY
		Province of KwaZulu-Natal	REGION: ALL
12.8	KZPRERC27160	82 - EMTSHEBHENI TO KWAMASHU TAXI RANK	
	108466 PICK UP PASSENGERS, I SET DOWN PAS	PASSENGERS, THEN LEFT TO CURNICK NDLOVU HIGHWA' LEFT TO XOLANI MNGADI AVENUE PICK UP PASSENGERS,	PICK UPMPASSENGERS, LEFT TO 108818 PICK UP PASSSENGERS, RIGHT TO Y PICK UP PASSENGERS, LEFT TO NTOMBI BIKO STREET PICK UP LEFT TO NTOMBI STREET, LEFT TO 1025, LEFT TO INDUSTRIAL PARK ROAD NGERS, INTO HUNSLET DRIVE, JOIN MALANDELA ROAD, RIGHT TO L
12.9	KZPRERC27161	31 - EMTSHEBHENI TO KWA MASHU HOSTEL	
	108466 PICK UP LEFT TO XOLAN MALANDELA RC	PASSENGERS, LEFT TO CURNICK NDLOVU HIGHWAY PIĆK I MNGADI AVENUE PICK UP PASSENGERS, LEFT TO NTOM	PICK UP PASSENGERS, LEFT TO108818 PICK UP PASSENGERS, RIGHT TO UP PASSENGERS, LEFT TO NTOMBI BIKO STREET PICK UP PASSENGERS, 31 STREET, LEFT TO 1025 PICK UP AND SET DOWN PASSENGERS, LEFT TO N PASSENGERS, LEFT TO JABULA ROAD, JOIN NTOKOZO ROAD INTO
12.10	KZPRERC27161	80 - EMTSHEBHENI TO MOUNT EDGECOMBE	
	108466 PICK UP LEFT TO XOLAN SIPHOSETHU R	PASSENGERS, LEFT TO CURNICK NDLOVU HIGHWAY PIĆK I MNGADI AVENUE PICK UP PASSENGERS, LEFT TO NTOMI	PICK UP PASSENGERS LEFT TO 108818 PICK UP PASSENGERS, RIGHT TO UP PASSENGERS, LEFT TO NTOMBI BIKO STREET PICK UP PASSENGERS, 31 STREET, LEFT TO M25, TO R102, PASS WHITEHOUSE, RIGHT TO ET DOWN PASSENGERS TO GOLF COURSE DRIVE, LEFT TO SIPHOSETHU XI RANK AND RETURN ON THE SAME ROUTE.
12.11	KZPRERC27162	29 - EMTSHEBHENI TO PHOENIX PLAZA	
	108466 PICK UP LEFT TO XOLAN RIGHT TO FERN	PASSENGERS, LEFT TO CURNICK NDLOVU HIGHWAY PICK II MNGADI AVENUE PICK UP PASSENGERS, RIGHT TO JUBA	PICK UP PASSENGERS, LEFT TO 108818 PICK UP PASSENGERS, RIGHT TO UP PASSENGERS, LEFT TO NTOMBI BIKO STREET PICK UP PASSENGERS, BLOSE STREET PICK UP PASSENGERS, RIGHT TO PAT MARSHALL STREET, RS, LEFT TO LENHAM DRIVE, LEFT TO PHOENIX HIGHWAY, RIGHT TO RETURN ON THE SAME ROUTE.

		transport Department: Transport		GAZETTE LGKZNG06-2022-MAY
	ALTERNATION OF ALTERNATION	Province of KwaZulu-Natal		REGION: ALL
1)	Application Nur	nber: APP0140179	2)	Gazette Number: LGKZNG06-2022-MAY
3)	Applicant: NA N ID NO. 82072110 Association: NG		4)	Applicant Address: P.O BOX 436 NQUTHU 3135
5)	Existing Licence ID NO. 69092058	e Holder: HN MASITENG 812080	6)	Existing Licence Holder Address: P.O. BOX 436 NQUTHU KWAZULU NATAL
7)	Type of applicat	tion: DECEASED TRANSFER AND NEW OPERATING	8)	3135 Operating Licence Number: LGKZN0203000087
9) 11)	Vehicle Type: M Region: UMZIN		10)	1 X 15 (SEATED) + 0 (STANDING)
12.1	 12.1 2207GY2207GY00050419 - CONDITIONS/RESTRICTIONS 1. PASSENGERS MAY BE PICKED UP AND / OR SET DOWN ONLY DESIGNATED TAXI RANKS OR TAXI STOPS, WHICH SHALL EXCLUDE BUS STO 2. ON THE INBOUND TRIP TO DURBAN, PIETERMARITZBURG, EMPANGENI, NEWCASTLE, VRYHEID, DUNDEE, LADYSMITH, AND JOHANNESBUR PASSENGERS MAY BE PICKED UP ON ROUTE FROM LEAVING THE MAGISTERIAL OF NOUTHU UNTIL REACHING THE DESTINATION RANK. 3. ON THE RETURN TRIP TO NQUTHU, NO PASSENGERS MAY BE SET DOWN UNTIL REACHING THE MAGISTERIAL DISTRICT OF NQUTHU. 4. ENTRY OR RANKING ON PRIVATE PROPERTY IS NOT PERMITTED WITHOUT THE WRITTENPERMISSION OF THE LANDLORD, A COPY OF WHI BE SUPPLIED TO THE BOARD BEFORE UPLIFTING THE OPERATING LICENCE 5. WITHOUT HAVING ENTERED INTO AN AGREEMENT WITH THE OTHER OPERATORS ON A COMMON ROUTE, AS CONTEMPLATED BY SECTION OF ACT 22 OF 2000, PICKING UP OR SETTING DOWN OF PASSENGERS ON SUCH ROUTE IS NOT PERMITTED. A COPY OF SUCH AGREEMENT M SUPPLIED TO THE BOARD. 6. AT RANKS, WHETHER ON-STREET OR OFF-STREET, ONLY THE TAXIS THAT CAN BE ACCOMMODATED IN THE DEMARCATED AREA MAY OC RANK, EXCESS VEHICLES MUST HOLD ELSEWHERE AT DESIGNATED HOLDING ARREARS. 7. RANK PERMITS OR LETTERS OF AUTHORITY MUST BE PRODUCED WHEN UPLIFTING, IN RESPECT OF ALL RANKS IN MUNICIPAL ARREARS, PARTICULAR MAJOR TOWNS AND CITIES AND IN PARTICULAR IN RESPECT OF INTER-PROVINCIAL DESTINATIONS. 8. THE VEHICLE MUST BE COVERED BY MOTOR VEHICLE INSURANCE AS WELL AS PERSONAL LIABILITY INSURANCE. 9. THE ALLOCATION OF ANY ROUTE OR PORTION OF HE ROUTE IS SUBJECT TO THE CONDITION THAT HAS BEEN APPROVED AND ALLOCATED 			STLE, VRYHEID, DUNDEE, LADYSMITH, AND JOHANNESBURG NO F NQUTHU UNTIL REACHING THE DESTINATION RANK. REACHING THE MAGISTERIAL DISTRICT OF NQUTHU. WRITTENPERMISSION OF THE LANDLORD, A COPY OF WHICH MUST SON A COMMON ROUTE, AS CONTEMPLATED BY SECTION88 (2) (B) DUTE IS NOT PERMITTED. A COPY OF SUCH AGREEMENT MUST BE BE ACCOMMODATED IN THE DEMARCATED AREA MAY OCCUPY TH REARS. TING, IN RESPECT OF ALL RANKS IN MUNICIPAL ARREARS, IN ER-PROVINCIAL DESTINATIONS. PERSONAL LIABILITY INSURANCE.
12.2	DUE TO IT HAVING BEEN APPROVED BASED ON INCORRECT OR FALSE INFORMATION SUPPLIED TO THE BOARD, OR AS A RESULT OF AN I SUCH INSTANCE THE OPERATING LICENCE MUST BE RETURNED TO THE BOARD FOR CORRECTION.		OR CORRECTION. ,PASSING THROUGH MELMOTH, RIGHT INTO R66 PASSING ND PROCEED TO STANGER ALONG R102,PASSING THROUGH TO R102 INTO UMNGENI ROAD (R102) SETTING DOWN AT DURBAN D LEOPOLD STREET, LEFT INTO MARKET STREET,RIGHT INTO SMITH D RETURN ALONG WARWICK AVENUE, RIGHT INTO ALICE STREET,	
12.3	LEFT INTO ALBERT STREET, RIGHT INTO UMNGENI ROAD AND RETURN TO NQUTHU ALONG THE FORWARD ROUTE IN REVERSE. 2207GY2202BQ10047668 - NQUTU TO NEWCASTLE FROM NQUTHU TAXI RANK INTO AND ALONG INTO AND ALONG 154 TO BLOOD RIVER, INTO R34(P41), INTO R37, LEFT INTO N11 AND PROCEED TO NEWCASTLE, INTO ALLEN STREET AT THE LAST ROBOT TURN LEFT AND RIGHT TO NEWCASTLE TAXI RANK RETURN TO NQUTHU ALONG THE FORWARD ROUTE IN REVERSE.			R,INTO R34(P41),INTO R37,LEFT INTO N11 AND PROCEED TO
12.4	FROM NQUTHU	0047669 - NQUTHU TO EMONDLO TO EMONDLO TAXI RANK ALONG F54,TURN OFF AT MASONI TURN ALONG THE FORWARD ROUTE IN REVERSE.	DO CRO	SSING WHICH BECOMES R9 PICKING UP AND DROPPING OFF EN
12.5	FROM NQUTHU BECOMES R14	AND PROCEED TO JUNCTION OF VRYHEID AND MELMOTH R	OADS V	BECOMES R9,PROCEED ALONG MONDLO/GOBINSIMBI WHICH VHICH BECOMES R43 AND PROCEED TO UTRECHT STREET IN IK AND RETURN ALONG THE FORWARD ROUTE IN REVERSE.
12.6	FROM NQUTHU		ALONG	8 F50-3 STRAIGHT TO NKANDLA TAXI RANK AND RETURN ALONG THE
12.7	FORWARD ROUTE IN REVERSE. 2207GY1205GJ10047654 - NQUTU TO JOHANNESBURG FROM NQUTHU TAXI RANK R66 PROCEED TO MNYANDU CROSSING TURN LEFT TO R33/R68 BYPASS DUNDEE ALONG VICTORIA STREET, INTO KARE LANDMAN, JOINING R68, RIGHT INTO AND LONG N11, BY PASS NEWCASTLE AND PROCEEDING THROUGH VOLKRUST ALONG JOUBERT STREET INT DAN PIENAAR STREET (R543) INTO AND ALONG R23 TO STANDERTON, PASSING THROUGH STANDERTON, ALONG BOTHA STREET, LOMBARD STREE KROG STREET INTO R23 BY PASSING GREYLINGSTAD AND BALFOUR TOWARDS HEIDELBERG, TURN RIGHT INTO N, PROCEED DIRECT INTO VOSLOORUS TAXI RANK AND PROCEED INTO AND ALONG NIT O GERMISTON TAXI RANK, OFF LOADING ONLY AND PROCEED DIRECT TO NZ AND ALONG N12, PEASE ROAD INTO BARA CITY TAXI RANK AND RETURN INTO NQUTHU ALONG THE FORWARD ROUTE IN REVERSE.			
12.8	FROM NQUTHU)0047657 - NQUTU TO EMPANGENI TAXI RANK ALONG THE SAME ROUTE AS IN3ABOVE,UP TO I I ROAD AND PROCEED DIRECT TO EMPANGENI TAXI RANK #		NI ALONG R66 AT KWALINI TURN LEFT INTO AND ALONG R34,WHICH FURN THE FORWARD ROUTE IN REVERSE.

4	transport Department: Transport Province of KwaZulu-Natal		GAZETTE LGKZNG06-2022-MAY REGION: ALL	
1)	Application Number: APP0140186	2)	Gazette Number: LGKZNG06-2022-MAY	
3)	Applicant: ZP NONGOGO ID NO. 8504151061085 Association: KOKSTAD TAXI OWNERS ASSOCIATION	4)	Applicant Address: 4169 SHAYAMOYA KOKSTAD 4700	
5)	Existing Licence Holder: AM NDUKU ID NO. 5301165714087	6)	Existing Licence Holder Address: P.O BOX 828 KOKSTAD	
7)	Type of application: NORMAL TRANSFER	8)	4700 Operating Licence Number: LGKZN0503000094	
9)	Vehicle Type: MINIBUS	10)	1 X 15 (SEATED) + 0 (STANDING)	
11)	Region: HARRY GWALA			
12.1	22024E31001F10052940 - 3.KOKSTAD TO BIZANA FROM DOWER STREET, (KOKSTAD TAXI RANK) JOIN MAIN STREET, 1 R61 PAKADE STATION TURN MAGUSHENI R61 TO BIZANA TAXI RANK	TURN TO GROO	M STREET, JOIN HOPE STREET, REJOIN 186 TO N2 DROP AND PASS ET AND ON RETURN SAME ROUTE TO KOKSTAD.	
12.2	22024E22019O10052934 - 1.KOKSTAD TO UMTATA FROM DOWER STREET (KOKSTAD TAXI RANK), JOIN MAIN STREET, PAKADE STATION N2 TURN OFF TO NTSIZWE ROAD IN MOUNT AYLIF QUMBU, N2 TO TSOLO N2 UMTATA THROUGH MADERIA STREET TO TO KOKSTAD.	F TAXI RANK, J	OIN R56 TO MOUNT FRERE TAXI RANK AT MAIN ROAD, № TO	
12.3		22024E22024E00052943 - KOKSTAD TO TABANKULU FROM KOKSTAD TAXI RANK DOWER STREET JOIN MAIN STREET, TURN TO GROOM STREET JOIN HOPE STREET 166 REJOIN R56 TO N2 DROP AND PASS PAKADE STATION TURN OFF TO NTSIZWA STREET DROP AT TAXI RANK JOIN 56 TURN OFF PUTHI TO TABANKULU TAXI RANK AT MAIN STREET		
12.4	22024E2100H310052944 - KOKSTAD TO PIETERMARITZBURG. FROM DOWER STREET (KOKSTAD TAXI RANK) JOIN MAIN STREET, GROOM STREET JOIN HOPE STREET REJOIN R56 DROP AND PASS UMZIMKULU, IXOPO, RICHMOND, THORNVILLE, JOIN ALEXANDRA STREET / ROAD TO FRENCH ROAD TO EDENDALE ROAD/R103/M70 TO STATION ROAD TAXI RANK IN PIETERMARITZBURG AND ON RETURN SAME ROUTE TO KOKSTAD IN REVERSE.			
12.5	22024E2100H310052945 - KOKSTAD TO PIETERMARITZBURG. FROM DOWER STREET (KOKSTAD TAXI RANK) ALONG MAIN STREET JOIN R94 DROP AND PASS R617 FRANKLIN TO SWARTBERG JOIN R617 DROP AND PASS UNDERBERG R617 BULWER AND BOSTON JOIN M70/ EDENDALE ROAD TO STATION ROAD TO TAXI RANK IN PIETERMARITZBURG AND ON RETURN SAME ROUTE TO KOKSTAD			
	RETURN SAME ROUTE TO KOKSTAD	ETERMARITZBU	IRG AND ON	
12.6	RETURN SAME ROUTE TO KOKSTAD 22024E22024E00052947 - 9.KOKSTAD TO MOUNT AYLIFF FROM DOWER STREET (KOKSTAD TAXI RANK) ALONG MAIN STREET	F, JOIN GROOM	STREET, AND JOIN HOPE STREET, JOIN 6 6, INTO N2 (DROP OF	
12.6	RETURN SAME ROUTE TO KOKSTAD 22024E22024E00052947 - 9.KOKSTAD TO MOUNT AYLIFF	F, JOIN GROOM MOUNT AYLIFF GROOM STREE A ROAD TO COI IRG, BOKSBUR(STREET, AND JOIN HOPE STREET, JOIN 5 6, INTO N2 (DROP OF TAXI RANK AND RETURN SAME ROUTE TO KOKSTAD. T, HOPE STREET, WMERCIAL ROAD IN PIETERMARITZBURG, JOIN № DROP AND PASS 3, SPRUIT AND ALBERTON STREET JOIN № TO RISSIK STREET TO	
-	RETURN SAME ROUTE TO KOKSTAD 22024E22024E00052947 - 9.KOKSTAD TO MOUNT AYLIFF FROM DOWER STREET (KOKSTAD TAXI RANK) ALONG MAIN STREET PASSENGERS), PASS PAKADE STATION INTO NTSIZWA ROAD, INTO 22024E11008Z10052951 - KOKSTAD TAXI RANK) JOIN MAIN STREET, (R56 TO UMZIMKULU, IXOPO, RICHMOND JOIN R617 JOIN ALEXANDR HOWICK, MOOI RIVER, HARRISMITH, WARDEN, VILLERS, HIELDELBE BREE STREET TO WANDERERS STREET TO PARK STATION TAXI RA	F, JOIN GROOM MOUNT AYLIFF GROOM STREE A ROAD TO COI RG, BOKSBUR NK. ON RETURI OIN R394 TO FR S MOOIRIVER, I NEWCASTLE, V NDRA, JOIN NT	STREET, AND JOIN HOPE STREET, JOIN B 6, INTO N2 (DROP OF TAXI RANK AND RETURN SAME ROUTE TO KOKSTAD. T, HOPE STREET, IMERCIAL ROAD IN PIETERMARITZBURG, JOIN N8 DROP AND PASS 3, SPRUIT AND ALBERTON STREET JOIN M2 TO RISSIK STREET TO N JOIN WOLMARANS STREET TO M2 HIGHWAY AND JOIN N8 AND USE ANKLIN, TO SWARTBERG, DROP AND PASS UNDERBURG, BULWER, ISTCOURT, JOIN N1 TO LADYSMITH THROUGH MAIN STREET OLKRUST, JOIN N1 TO LADYSMITH THROUGH MAIN STREET OLKRUST, JOIN N23 TO STANDERTON ALONG R23/ R546/R547/R50 DROP AND PASS DEVON, SPRINGS, BRAKPAN, GERMISTON TO M2 TAXI RANK IN JOHANNESBURG AND ON RETURN JOIN WOLMARANS	
12.7	RETURN SAME ROUTE TO KOKSTAD 22024E22024E00052947 - 9.KOKSTAD TO MOUNT AYLIFF FROM DOWER STREET (KOKSTAD TAXI RANK) ALONG MAIN STREET PASSENGERS), PASS PAKADE STATION INTO NTSIZWA ROAD, INTO 22024E11008Z10052951 - KOKSTAD TO JOHANNESBURG FROM DOWER STREET (KOKSTAD TAXI RANK) JOIN MAIN STREET, CR6 TO UMZIMKULU, IXOPO, RICHMOND JOIN R617 JOIN ALEXANDR HOWICK, MOOI RIVER, HARRISMITH, WARDEN, VILLERS, HIELDELBE BREE STREET TO WANDERES STREET TO PARK STATION TAXI RA THE SAME ROUTE TO KOKSTAD IN REVERSE. 22024E11008Z10052953 - KOKSTAD TO JOHANNESBURG FROM DOWER STREET (KOKSTAD TAXI RANK) INTO MAIN STREET J BOSTON, MPOPHOMENI, JOIN N3 AT HOWICK THEN DROP AND PAS. REJOIN THE N11 THEN DROP AND PASS LADYSMITH, DANHAUSER, I AND ALONG R546 DROP AND PASS EMBALENHLE SECUNDA TO LEA TO RISSIK STREET TO BREE STREET TO WANDERERS STREET TO PARE	F, JOIN GROOM MOUNT AYLIFF GROOM STREE A ROAD TO COI CRG, BOKSBURG NK. ON RETURI OIN R394 TO FR S MOOIRIVER, F NEWCASTLE, V NDRA, JOIN NI7 PARK STATION STAD IN REVEF PE STREET, RE	STREET, AND JOIN HOPE STREET, JOIN B 6, INTO N2 (DROP OF TAXI RANK AND RETURN SAME ROUTE TO KOKSTAD. T, HOPE STREET, WMERCIAL ROAD IN PIETERMARITZBURG, JOIN NS DROP AND PASS S, SPRUIT AND ALBERTON STREET JOIN N2 TO RISSIK STREET TO N JOIN WOLMARANS STREET TO N2 HIGHWAY AND JOIN N8 AND USE ANKLIN, TO SWARTBERG, DROP AND PASS UNDERBURG, BULWER, ESTCOURT, JOIN N1 TO LADYSMITH THROUGH MAIN STREET OLKRUST, JOIN N1 TO LADYSMITH THROUGH MAIN STREET OLKRUST, JOIN N1 TO LADYSMITH THROUGH MAIN STREET OLKRUST, JOIN N23 TO STANDERTON ALONG R23/ R546/R547/R50 DROP AND PASS DEVON, SPRINGS, BRAKPAN, GERMISTON TO M2 TAXI RANK IN JOHANNESBURG AND ON RETURN JOIN WOLMARANS SSE.	
12.7	RETURN SAME ROUTE TO KOKSTAD 22024E22024E00052947 - 9.KOKSTAD TO MOUNT AYLIFF FROM DOWER STREET (KOKSTAD TAXI RANK) ALONG MAIN STREET PASSENGERS), PASS PAKADE STATION INTO NTSIZWA ROAD, INTO 22024E11008Z10052951 - KOKSTAD TAXI RANK) ALONG MAIN STREET, (R56 TO UMZIMKULU, IXOPO, RICHMOND JOIN R617 JOIN ALEXANDR HOWICK, MOOI RIVER, HARRISMITH, WARDEN, VILLERS, HIELDELBE BREE STREET TO WANDERERS STREET TO PARK STATION TAXI RA THE SAME ROUTE TO KOKSTAD TAXI RANK, JOIN MAIN STREET, J BOSTON, MPOPHOMENI, JOIN N3 AT HOWICK THEN DROP AND PASS REJOIN THE N11 THEN DROP AND PASS LMDYSMITH, DANHAUSER, I AND ALONG R546 DROP AND PASS EMBALENHLE SCUNDA TO LEA TO RISSIK STREET TO BREE STREET TO WANDERERS STREET TO KOKSTAD TO ALESAND STREET TO MANDERY BOSTON, MPOPHOMENI, JOIN N3 AT HOWICK THEN DROP AND PASS REJOIN THE N11 THEN DROP AND PASS LADYSMITH, DANHAUSER, I AND ALONG R546 DROP AND PASS EMBALENHLE SECUNDA TO LEA TO RISSIK STREET TO BREE STREET TO WANDERERS STREET TO LEA STREET TO MA HIGHWAY TO N& AND VIA THE SAME ROUTE TO KOK 22024E3203J10127314 - KOKSTAD TO FLAGSTAFF FROM DOWER STREET, MAIN STREET, TO GROOM STREET JOIN HO STATION JOIN R61, PASS MAGUSHENI TO FLAGSTAFF TAXI RANK AN 22024E22026D10127323 - 26. KOKSTAD TO HARDING <td>F, JOIN GROOM MOUNT AYLIFF GROOM STREE A ROAD TO COI RG, BOKSBURG NK. ON RETURI OIN R394 TO FR S MOOIRIVER, F NEWCASTLE, V NDRA, JOIN NI7 ARK STATION STAD IN REVEF PE STREET, RE ID BACK SAME</td> <td>STREET, AND JOIN HOPE STREET, JOIN 86, INTO N2 (DROP OF TAXI RANK AND RETURN SAME ROUTE TO KOKSTAD. T, HOPE STREET, WMERCIAL ROAD IN PIETERMARITZBURG, JOIN N3 DROP AND PASS G, SPRUIT AND ALBERTON STREET JOIN M2 TO RISSIK STREET TO N JOIN WOLMARANS STREET TO M2 HIGHWAY AND JOIN N5 AND USE ANKLIN, TO SWARTBERG, DROP AND PASS UNDERBURG, BULWER, ESTCOURT, JOIN N1 TO LADYSMITH THROUGH MAIN STREET OLKRUST, JOIN N1 TO LADYSMITH THROUGH MAIN STREET OLKRUST, JOIN N23 TO STANDERTON ALONG R23/ R546/R547/R50 DROP AND PASS DEVON, SPRINGS, BRAKPAN, GERMISTON TO M2 TAXI RANK IN JOHANNESBURG AND ON RETURN JOIN WOLMARANS RSE. JOIN R56 TO N2, DROP OFF PASSENGERS AND PASS R51 PAKADE ROUTE TO KOKSTAD.</td>	F, JOIN GROOM MOUNT AYLIFF GROOM STREE A ROAD TO COI RG, BOKSBURG NK. ON RETURI OIN R394 TO FR S MOOIRIVER, F NEWCASTLE, V NDRA, JOIN NI7 ARK STATION STAD IN REVEF PE STREET, RE ID BACK SAME	STREET, AND JOIN HOPE STREET, JOIN 8 6, INTO N2 (DROP OF TAXI RANK AND RETURN SAME ROUTE TO KOKSTAD. T, HOPE STREET, WMERCIAL ROAD IN PIETERMARITZBURG, JOIN N3 DROP AND PASS G, SPRUIT AND ALBERTON STREET JOIN M2 TO RISSIK STREET TO N JOIN WOLMARANS STREET TO M2 HIGHWAY AND JOIN N5 AND USE ANKLIN, TO SWARTBERG, DROP AND PASS UNDERBURG, BULWER, ESTCOURT, JOIN N1 TO LADYSMITH THROUGH MAIN STREET OLKRUST, JOIN N1 TO LADYSMITH THROUGH MAIN STREET OLKRUST, JOIN N23 TO STANDERTON ALONG R23/ R546/R547/R50 DROP AND PASS DEVON, SPRINGS, BRAKPAN, GERMISTON TO M2 TAXI RANK IN JOHANNESBURG AND ON RETURN JOIN WOLMARANS RSE. JOIN R56 TO N2, DROP OFF PASSENGERS AND PASS R51 PAKADE ROUTE TO KOKSTAD.	
12.7 12.8 12.9	RETURN SAME ROUTE TO KOKSTAD 22024E22024E00052947 - 9.KOKSTAD TO MOUNT AYLIFF FROM DOWER STREET (KOKSTAD TAXI RANK) ALONG MAIN STREET PASSENGERS), PASS PAKADE STATION INTO NTSIZWA ROAD, INTO 22024E11008Z10052951 - KOKSTAD TAXI RANK) JOIN MAIN STREET, R56 TO UMZIMKULU, IXOPO, RICHMOND JOIN R617 JOIN ALEXANDR, HOWICK, MOOI RIVER, HARRISMITH, WARDEN, VILLERS, HIELDELBE BREE STREET TO VANDERES STREET TO PARK STATION TAXI RA THE SAME ROUTE TO KOKSTAD TAXI RANK) JOIN MAIN STREET, J STOM DOWER STREET (KOKSTAD TAXI RANK) INTO MAIN STREET JOIN THE SAME ROUTE TO KOKSTAD IN REVERSE. 22024E11008Z10052953 - KOKSTAD TO JOHANNESBURG FROM DOWER STREET (KOKSTAD TAXI RANK) INTO MAIN STREET J BOSTON, MPOPHOMENI, JOIN N3 AT HOWICK THEN DROP AND PASS REJOIN THE N11 THEN DROP AND PASS LADYSMITH, DANHAUSER, AND ALONG R546 DROP AND PASS EMBALENHLE SECUNDA TO LEA TO RISSIK STREET TO BREE STREET TO WANDERERS STREET TO F STREET TO M2 HIGHWAY TO N8 AND VIA THE SAME ROUTE TO KOK 22024E3203JI10127314 - KOKSTAD TO FLAGSTAFF FROM DOWER STREET, MAIN STREET, TO GROOM STREET JOIN HO STATION JOIN R61, PASS MAGUSHENI TO FLAGSTAFF TAXI RANK AN	F, JOIN GROOM MOUNT AYLIFF GROOM STREE A ROAD TO COI IRG, BOKSBURR NK. ON RETURN OIN R394 TO FR S MOOIRIVER, F NEWCASTLE, V NDRA, JOIN NI7 PARK STATION STAD IN REVEF PE STREET, RE D BACK SAME OIN HOPE STR	STREET, AND JOIN HOPE STREET, JOIN 8 6, INTO N2 (DROP OF TAXI RANK AND RETURN SAME ROUTE TO KOKSTAD. T, HOPE STREET, WMERCIAL ROAD IN PIETERMARITZBURG, JOIN N3 DROP AND PASS G, SPRUIT AND ALBERTON STREET JOIN M2 TO RISSIK STREET TO N JOIN WOLMARANS STREET TO M2 HIGHWAY AND JOIN N5 AND USE ANKLIN, TO SWARTBERG, DROP AND PASS UNDERBURG, BULWER, ESTCOURT, JOIN N1 TO LADYSMITH THROUGH MAIN STREET OLKRUST, JOIN N1 TO LADYSMITH THROUGH MAIN STREET OLKRUST, JOIN N23 TO STANDERTON ALONG R23/ R546/R547/R50 DROP AND PASS DEVON, SPRINGS, BRAKPAN, GERMISTON TO M2 TAXI RANK IN JOHANNESBURG AND ON RETURN JOIN WOLMARANS RSE. JOIN R56 TO N2, DROP OFF PASSENGERS AND PASS R51 PAKADE ROUTE TO KOKSTAD.	
12.7 12.8 12.9	RETURN SAME ROUTE TO KOKSTAD 22024E22024E00052947 - 9.KOKSTAD TO MOUNT AYLIFF FROM DOWER STREET (KOKSTAD TAXI RANK) ALONG MAIN STREET PASSENGERS), PASS PAKADE STATION INTO NTSIZWA ROAD, INTO 22024E11008Z10052951 - KOKSTAD TO JOHANNESBURG FROM DOWER STREET (KOKSTAD TAXI RANK) JOIN MAIN STREET, C R56 TO UMZIMKULU, IXOPO, RICHMOND JOIN R617 JOIN ALEXANDR. HOWICK, MOOI RIVER, HARRISMITH, WARDEN, VILLERS, HIELDELBE BREE STREET TO VARKES STREET TO PARK STATION TAXI RA THE SAME ROUTE TO KOKSTAD IN REVERSE. 22024E11008Z10052953 - KOKSTAD TO JOHANNESBURG FROM DOWER STREET (KOKSTAD TAXI RANK) INTO MAIN STREET J BOSTON, MPOPHOMENI, JOIN N3 AT HOWICK THEN DROP AND PAS REJOIN THE N11 THEN DROP AND PASS LADYSMITH, DANHAUSER, I AND ALONG R546 DROP AND PASS EMBALENHLE SECUNDA TO LEA TO RISSIK STREET TO BREE STREET TO WANDERERS STREET TO F STREET TO M2 HIGHWAY TO N3 AND VIA THE SAME ROUTE TO KOK 22024E3203J10127314 - KOKSTAD TO FLAGSTAFF FROM DOWER STREET, MAIN STREET, TO GROOM STREET JOIN HO STATION JOIN R61, PASS MAGUSHENI TO FLAGSTAFF TAXI RANK AM 22024E22026D10127323 - 26. KOKSTAD TO HARDING FROM DOWER STREET, MAIN STREET, TURN TO GROOM STREET, J RANK IN MAIN STREET AND ON RETURN SAME ROUTE TO KOKSTAD	F, JOIN GROOM MOUNT AYLIFF GROOM STREE" A ROAD TO COI GRG, BOKSBURG NK. ON RETURI OIN R394 TO FR S MOOIRIVER, F NEWCASTLE, V NDRA, JOIN NI7 ARK STATION STAD IN REVEF PE STREET, RE D BACK SAME OIN HOPE STRIE	STREET, AND JOIN HOPE STREET, JOIN 16 6, INTO N2 (DROP OF TAXI RANK AND RETURN SAME ROUTE TO KOKSTAD. T, HOPE STREET, WMERCIAL ROAD IN PIETERMARITZBURG, JOIN N8 DROP AND PASS 3, SPRUIT AND ALBERTON STREET JOIN N2 TO RISSIK STREET TO N JOIN WOLMARANS STREET TO 12 HIGHWAY AND JOIN N8 AND USE ANKLIN, TO SWARTBERG, DROP AND PASS UNDERBURG, BULWER, ESTCOURT, JOIN N1 TO LADYSMITH THROUGH MAIN STREET OLKRUST, JOIN N1 TO LADYSMITH THROUGH MAIN STREET OLKRUST, JOIN N23 TO STANDERTON ALONG R23/ R546/R547/R50 DROP AND PASS DEVON, SPRINGS, BRAKPAN, GERMISTON TO N2 TAXI RANK IN JOHANNESBURG AND ON RETURN JOIN WOLMARANS RSE. JOIN 166 TO N2, DROP OFF PASSENGERS AND PASS F61 PAKADE ROUTE TO KOKSTAD.	
12.7 12.8 12.9	RETURN SAME ROUTE TO KOKSTAD 22024E22024E00052947 - 9.KOKSTAD TO MOUNT AYLIFF FROM DOWER STREET (KOKSTAD TAXI RANK) ALONG MAIN STREET PASSENGERS), PASS PAKADE STATION INTO NTSIZWA ROAD, INTO 22024E11008Z10052951 - KOKSTAD TAXI RANK) ALONG MAIN STREET, (R56 TO UMZIMKULU, IXOPO, RICHMOND JOIN R617 JOIN ALEXANDR, HOWICK, MOOI RIVER, HARRISMITH, WARDEN, VILLERS, HIELDELBE BREE STREET TO VANDERES STREET TO PARK STATION TAXI RA THE SAME ROUTE TO KOKSTAD TAXI RANK, JOIN MAIN STREET, JOIN ALEXANDR, HOWICK, MOOI RIVER, HARRISMITH, WARDEN, VILLERS, HIELDELBE BORE STREET TO WANDERES STREET TO PARK STATION TAXI RA THE SAME ROUTE TO KOKSTAD TAXI RANK, INTO MAIN STREET J BOSTON, MPOPHOMENI, JOIN N3 AT HOWICK THEN DROP AND PASS FROM DOWER STREET (KOKSTAD TAXI RANK) INTO MAIN STREET JO PAND ALONG R546 DROP AND PASS LADYSMITH, DANHAUSER, I AND ALONG R546 DROP AND PASS EMBALENHLE SECUNDA TO LEA TO RISSIK STREET TO BREE STREET TO WANDERERS STREET TO F STREET TO M2 HIGHWAY TO N8 AND VIA THE SAME ROUTE TO KOK 22024E3203JI10127314 - KOKSTAD TO FLAGSTAFF FROM DOWER STREET, MAIN STREET, TO GROOM STREET JOIN HO STATION JOIN R61, PASS MAGUSHENI TO FLAGSTAFF TAXI RANK AN 22024E22026D10127323 - 26. KOKSTAD TO HARDING FROM DOWER STREET, MAIN STREET, TURN TO GROOM STREET, J RANK IN MAIN STREET (MOKSTAD TO MATATIELE	T, JOIN GROOM MOUNT AYLIFF GROOM STREE A ROAD TO COI IRG, BOKSBURK NK. ON RETURN OIN R394 TO FR S MOOIRIVER, I NEWCASTLE, V NDRA, JOIN NIT PARK STATION STAD IN REVEF ID BACK SAME OIN HOPE STRE D BACK SAME OIN HOPE STRE N RETURN ALC T, JOIN GROOM OAD TO NB TO G	STREET, AND JOIN HOPE STREET, JOIN B 6, INTO N2 (DROP OF TAXI RANK AND RETURN SAME ROUTE TO KOKSTAD. T, HOPE STREET, MERCIAL ROAD IN PIETERMARITZBURG, JOIN N3 DROP AND PASS 3, SPRUIT AND ALBERTON STREET JOIN M2 TO RISSIK STREET TO N JOIN WOLMARANS STREET TO M2 HIGHWAY AND JOIN N3 AND USE ANKLIN, TO SWARTBERG, DROP AND PASS UNDERBURG, BULWER, ISTCOURT, JOIN N1 TO LADYSMITH THROUGH MAIN STREET OLKRUST, JOIN N23 TO STANDERTON ALONG R23/ R546/R547/R50 DROP AND PASS DEVON, SPRINGS, BRAKPAN, GERMISTON TO M2 TAXI RANK IN JOHANNESBURG AND ON RETURN JOIN WOLMARANS RSE. JOIN R66 TO N2, DROP OFF PASSENGERS AND PASS R61 PAKADE ROUTE TO KOKSTAD. EET, REJOIN R66 PASS STAFFORD'S POST, JOIN N2 TO HARDING TREET, JOIN HOPE STREET TURN TO R66 DROP AND PASS ING THE SAME ROUTE TO KOKSTAD IN REVERSE. STREET, AND JOIN HOPE STREET, JOIN R66 DROP AND PASS ING THE SAME ROUTE TO KOKSTAD IN REVERSE.	
12.7 12.8 12.9 12.10	RETURN SAME ROUTE TO KOKSTAD 22024E22024E00052947 - 9.KOKSTAD TO MOUNT AYLIFF FROM DOWER STREET (KOKSTAD TAXI RANK) ALONG MAIN STREET PASSENGERS), PASS PAKADE STATION INTO NTSIZWA ROAD, INTO 22024E11008Z10052951 - KOKSTAD TO JOHANNESBURG FROM DOWER STREET (KOKSTAD TAXI RANK) JOIN MAIN STREET, CR56 TO UMZIMKULU, IXOPO, RICHMOND JOIN R617 JOIN ALEXANDR HOWICK, MOOI RIVER, HARRISMITH, WARDEN, VILLERS, HIELDELBE BREE STREET TO WANDERES STREET TO PARK STATION TAXI RA THE SAME ROUTE TO KOKSTAD IN REVERSE. 22024E11008Z10052953 - KOKSTAD TO JOHANNESBURG FROM DOWER STREET (KOKSTAD TAXI RANK) INTO MAIN STREET J BORTON, MPOPHOMENI, JOIN N3 AT HOWICK THEN DROP AND PAS REJOIN THE N11 THEN DROP AND PASS LADYSMITH, DANHAUSER, I AND ALONG R546 DROP AND PASS EMBALENHLE SECUNDA TO LEXA TO RISSIK STREET TO BREE STREET TO WANDERERS STREET TO F STREET TO M2 HIGHWAY TO N3 AND VIA THE SAME ROUTE TO KOK 22024E22026D10127314 - KOKSTAD TO FLAGSTAFF FROM DOWER STREET, MAIN STREET, TURN TO GROOM STREET JOIN HO STATION JOIN R61, PASS MAGUSHENI TO FLAGSTAFF FROM DOWER STREET, MAIN STREET, TURN TO GROOM STREET JOIN HO STATION JOIN R61, PASS MAGUSHENI TO FLAGSTAFF FROM DOWER STREET, MAIN STREET, TURN TO GROOM STREET, JOIN HO STATION JOIN R61,	F, JOIN GROOM MOUNT AYLIFF GROOM STREE A ROAD TO COI RG, BOKSBURG NK. ON RETURI OIN R394 TO FR S MOOIRIVER, F S MOOIRIVER, F NEWCASTLE, V NDRA, JOIN NI7 PARK STATION ' STAD IN REVEF DI BACK SAME OIN HOPE STREET, RE D BACK SAME OIN HOPE STRE D BACK SAME OIN HOPE STRE D BACK SAME OIN BARKER S' N RETURN ALC F, JOIN GROOM DAD TO N3 TO G I RANK TO THE JOIN R994 VIA FI O JOHANNESE	STREET, AND JOIN HOPE STREET, JOIN B 6, INTO N2 (DROP OF TAXI RANK AND RETURN SAME ROUTE TO KOKSTAD. T, HOPE STREET, WMERCIAL ROAD IN PIETERMARITZBURG, JOIN N8 DROP AND PASS 3, SPRUIT AND ALBERTON STREET JOIN M2 TO RISSIK STREET TO N JOIN WOLMARANS STREET TO M2 HIGHWAY AND JOIN N8 AND USE ANKLIN, TO SWARTBERG, DROP AND PASS UNDERBURG, BULWER, ESTCOURT, JOIN N1 TO LADYSMITH THROUGH MAIN STREET OLKRUST, JOIN N23 TO STANDERTON ALONG R23/ R546/R547/R50 DROP AND PASS DEVON, SPRINGS, BRAKPAN, GERMISTON TO M2 TAXI RANK IN JOHANNESBURG AND ON RETURN JOIN WOLMARANS R5E. JOIN F66 TO N2, DROP OFF PASSENGERS AND PASS F61 PAKADE ROUTE TO KOKSTAD. EET, REJOIN F86 PASS STAFFORD'S POST, JOIN N2 TO HARDING TREET, JOIN HOPE STREET TURN TO F86 DROP AND PASS ING THE SAME ROUTE TO KOKSTAD IN REVERSE. STREET, AND JOIN HOPE STREET INTO N36 DROP AND PASS ING THE SAME ROUTE TO SMITH STREET TO M4 TO BROOK STREET ATRE LANE, JOIN WEST STREET INTO RUSSEL STREET INTO 13 AND RANKLIN, SWARTBERG AND JOIN F617 TO UNDERBERG, BULWER, SMITH, WARDEN, VILLERS, HEILDBERG, BOKSBURG, SPRUIT, UNG TAXI RANK AT PARK STATION IN GAUTENG, AND ON RETURN SMITH, WARDEN, VILLERS, HEILDBERG, BOKSBURG, SPRUIT, SMITH, WARDEN ON RETURN	

	Dep Tran	ansport partment: hsport vince of KwaZulu-Natal		GAZETTE LGKZNG06-2022-MAY REGION: ALL
1)	Application Number: A	APP0140192	2)	Gazette Number: LGKZNG06-2022-MAY
3)	Applicant: LM NKOSI ID NO. 5602155543083 Association: VRYHEID	3	4)	Applicant Address: P O BOX 1548 VRYHEID KWAZULU NATAL
5)	Existing Licence Hold ID NO. NOT APPLICAE		6)	3100 Existing Licence Holder Address: NOT APPLICABLE
7)	Type of application: N	EW OPERATING LICENCE	8)	Operating Licence Number: LGKZN0803000489
9)	Vehicle Type: MINIBUS	3	10)	1 X 15 (SEATED) + 0 (STANDING)
11)	Region: ZULULAND			
12.1	2100M12206KG1004770	1 - VRYHEID PLAZA TAXI RANK TO MSAHWENI TAXI R	ANK	
				TAXI RANK IN VRYHEID INTO STRETCH CRESCENT ROAD, TURN ATHI POST OFFICE AND CONTINUE TO MSAHWENI STORE TAXI
12.2	2100M11000FT1004769	2 - VRYHEID TO WANDERERS & WOLMARANS (WANDE	ERERS &	WOLMARANS)
	STREET, LEFT INTO JC PASSING GREYLINGST	UBERT STREET, THEN RIGHT AGAIN INTO PIENAAR S	STREET, N3 PASS	REET, INTO 84 AND TURN RIGHT INTO N11 INTO LAINGSNEK IN VOLKRUST, THEN CONTINUE WITH 83 PAST STANDERTON, ING HEIDELBERG TURN LEFT TO M2 WEST, TURN INTO RISSIK IRG, AND RETURN USING THE SAME ROUTE
12.3	2207J52202DH1012101	1 - VRYHEID TO LADYSMITH		
		TINUE WITH THE SAME ROAD AND JOIN M1 AND CONT		ME R33 CONTINUE WITH SAME ROAD PASS DUNDEE JOIN R602 ITH THE SAME ROAD UNTIL REACHING LADYSMITH TAXI RANK,
12.4	2207J51205GJ10176473	3 - VRYHEID TO JOHANNESBURG		
	FROM VRYHEID PLAZA TAXI RANK INTO STREET CRESCENT ROAD TURN LEFT IN F69 TURN LEFT INTO P34/4 CONTINUE WITH PAULPIETERSBURG PROCEED WITH R33 AND TURN LEFT INTO N2 CONTINUE WITH N2 INTO PIET RETIEF CONTINUE WITH N2 INTO ERMELO, CONTINUE WITH N2 PASS BETHAL AND JOIN N17,CONTINUE AND PASS LEANDRA, PROCEED WITH N17, PASS SPRINGS PASS TOLL GATE AND JOIN N9 PROCEED WITH N3 JOIN M2 WEST TURN INTO RISSIK STREET, INTO DE VILLIERS INTO WANDERERS STREET TAXI RANK IN JOHANNESBURG RETURN JOURNEY SAME AS FORWARD JOURNEY.			
12.5	2207J52100FK10047693	3 - VRYHEID PLAZA TAXI RANK TO NONGOMA		
				TO R66, CONTINUE WITH THE SAME ROAD, TURN RIGHT INTO R618, INTO NONGOMA TAXI RANK AND RETURN USING THE SAME
12.6	2100M12206YW1004769	95 - VRYHEID PLAZA TAXI RANK TO MAHLABATHINI		
	TURN RIGHT INTO MAH	ILABATHINI THEN PROCEED TO MASHONA TAXI RANK		/IE ROAD TURN LEFT INTO R66 AND CONTINUE WITH R66, THEN ETURN USING THE SAME ROUTE
12.7	FROM VRYHEID PLAZA ROAD, PASS MELMOTH			FT INTO EAST STREET INTO R 4 AND CONTINUE WITH THE SAME TURN RIGHT INTO EMPANGENI TAXI RANK AND RETURN.
12.8		7 - VRYHEID PLAZA TAXI RANK TO DURBAN		
	GINGINDLOVU TILL JOI TURN RIGHT INTO LEO UMGENI ROAD AGAIN I	FROM VRYHEID PLAZA TAXI RANK LEFT INTO EAST STREET INTO R4 AND CONTINUE ALONG R34, PASS MELMOTH JOINING R66, PASS ESHOWE, PASS GINGINDLOVU TILL JOIN N2 PROCEED ALONG N2, PASS BALLITO THEN CONTINUE ALONG R34, PASS MELMOTH JOINING R66, PASS ESHOWE, PASS TURN RIGHT INTO LEOPARD STREET THEN JOIN BEREA ROAD, CONTINUE INTO NEW MARKET TURN INTO OLD FORT ROAD THEN TURN LEFT INTO UMGENI ROAD AGAIN INTO NEW DURBAN STATION TAXI RANK AND RETURN. RETURN JOURNEY: SAME AS FORWARD JOURNEY		
12.9	2100M12100HB1004769	8 - VRYHEID PLAZA TO PONGOLA		
		TAXI RANK INTO STRETCH CRESCENT, TURN LEFT IN INTO N2 AND PROCEED UNTIL REACHING PONGOLA T		CONTINUE ALONG R69, PASS LOUWSBURG, CONTINUE ALONG IK, AND RETURN.
	RETURN JOURNEY: SA			
12.10		9 - VRYHEID PLAZA TO PAULPIETTERSBURG.		
	AND TURN RIGHT INTO	, TAXI RANK INTO STRETCH CRESCENT ROAD, TURN) PAULPIETTERSBURG TAXI RANK.	LEFT IN	TO R69, TURN LEFT INTO P34/4, CONTINUE WITH THE SAME ROAD
	RETURN.			
	RIGHT INTO PAULPIET	, TAXI RANK, INTO CHURCH STREET, TURN RIGHT INT TERSBURG TAXI RANK AND RETURN. ME AS FORWARD JOURNEY.	O EMME	ET STREET, JOIN 133, CONTINUE WITH THE SAME ROAD AND TURN
12.11	2100M121004P1004770	0 - VRYHEID PLAZA TAXI RANK TO DUNDEE.		
		ATAXI RANK, TURN RIGHT INTO CHURCH STREET, CO HT INTO DUNDEE TAXI RANK AND RETURN.	NTINUE	ALONG CHURCH STREET, JOIN 184 BECOMING R33, INTO AND
	RETURN JOURNEY: SAME AS FORWARD JOURNEY.			

		transport Department: Transport Province of KwaZulu-Natal	GAZETTE LGKZNG06-2022-MAY REGION: ALL
12.12	2207J52207GY10	121010 - VRYHEID TO NQUTHU.	
		TAXI RANK INTO CHURCH STREET AND JOIN WITH THE SAME ROAD AND TURN LEFT INTO	R34,CONTINUE WITH THE SAME ROAD AND TURN LEFT AT BLOOD RIVER INTO NQUTHU TAXI RANK.
	RETURN JOURN	EY: SAME AS FORWARD JOURNEY.	
FROM VRYHEID PLAZA TAXI RANK INTO CHURCH STREET THEN TURN LEFT INTO EAST STREET AND JOIN 184 CONTINUE WITH THE S TURN RIGHT INTO P463 CONTINUE WITH THE SAME ROAD INTO EMONDLO AND CONTINUE PASS MONDLO AND TURN LEFT INTO 154 THE SAME ROAD AND TURN LEFT INTO NQUTHU TAXI RANK.			TO EMONDLO AND CONTINUE PASS MONDLO AND TURN LEFT INTO F54 CONTINUE WITH
	RETURN JOURN	EY SAME AS FORWARD JOURNEY.	
12.13	12.13 2207J52207EP10121012 - VRYHEID TO NKANDLA.		
	FROM VRYHEID PLAZA TAXI RANK INTO CHURCH STREET, AND JOIN 184, CONTINUE WITH THE SAME ROAD AND TURN LEFT INTO 1954 AT BLOODRIVER, CONTINUE WITH THE SAME ROAD AND TURN RIGHT INTO FORT LUWIS, CONTINUE WITH THE SAME ROAD AND TURN RIGHT INTO FORT LUWIS, CONTINUE WITH THE SAME ROAD AND TURN RIGHT INTO FORT LUWIS, CONTINUE WITH THE SAME ROAD AND TURN RIGHT INTO FORT LUWIS, CONTINUE WITH THE SAME ROAD AND TURN RIGHT INTO FORT LUWIS, CONTINUE WITH THE SAME ROAD AND TURN RIGHT INTO FORT LUWIS, CONTINUE WITH THE SAME ROAD AND TURN RIGHT INTO FORT LUWIS, CONTINUE WITH THE SAME ROAD AND TURN RIGHT INTO FORT LUWIS, CONTINUE WITH THE SAME ROAD AND TURN RIGHT INTO FORT LUWIS, CONTINUE WITH THE SAME ROAD AND TURN RIGHT INTO FORT LUWIS, CONTINUE WITH THE SAME ROAD AND TURN RIGHT INTO FORT LUWIS, CONTINUE WITH THE SAME ROAD AND TURN RIGHT INTO FORT LUWIS, CONTINUE WITH THE SAME ROAD UNTIL NKANDLA TAXI RANK.		
RETURN JOURNEY: SAME AS FORWARD JOURNEY.			
12.14	2100M12100F510	0047694 - VRYHEID PLAZA TAXI RANK TO NE	VCASTLE.
	FROM VRYHEID TAXI RANK INTO CHURCH STREET, INTO P3 TURN RIGHT AT BLOOD RIVER, PASS UTRCHT, THEN TURN LEFT INTO P3 THEN TURN RIGHT AND JOINING ALLEN STREET, PROCEED INTO NEWCASTLE TAXI RANK AND RETURN.		
	RETURN JOURN	EY: SAME AS FORWARD JOURNEY.	
12.15	34/4 BECOMES M LEFT TO N 2, BE	/ARSHALK STREET, BECOMES HOOG STREE COMES CHURCH STREET WHEN ENTERING NK AND RETURN ON THE SAME ROUTE.	LEFT TO KERK STREET, KERK BECOMES STRETCH CRESCENT, LEFT TO R9, LEFT TO P T, TURN RIGHT TO R33, PASS PAUL PIETERSBURG, AND CONTINUE ALONG R33, TURN PIET RETIEF, OFF RAMP AND TURN LEFT TO BRAND STREET AND TURN RIGHT TO PIET
	FROM VRYHEID HOOG STREET,	TAXI RANK TURN RIGHT TO KERK STREET, I RIGHT TO R33, PASS PAUL PIETERSBURG, L	RIGHT TO EMMETT STREET, BECOMES R33, LEFT TO MARSHALK STREET, BECOMES EFT TO N2, BECOMES CHURCH STREET WHEN ENTERING PIET RETIEF, OFF RAMP AND ETIEF TAXI RANK AND RETURN ON THE SAME ROUTE.

		transport Department:		GAZETTE LGKZNG06-2022-MAY
4		Transport Province of KwaZulu-Natal		REGION: ALL
1)	Application Nur	nber: APP0140193	2)	Gazette Number: LGKZNG06-2022-MAY
3)	Applicant: LM N ID NO. 5602155 Association: VF		4)	Applicant Address: P O BOX 1548 VRYHEID KWAZULU NATAL
5)	Existing Licenc ID NO. NOT APP	e Holder: NOT APPLICABLE PLICABLE	6)	3100 Existing Licence Holder Address: NOT APPLICABLE
7)	Type of applica	tion: NEW OPERATING LICENCE	8)	Operating Licence Number: LGKZN0803000871
9)	Vehicle Type: M		10)	1 X 15 (SEATED) + 0 (STANDING)
11)	Region: ZULUL			
12.1	FROM VRYHEID LEFT INTO R69,	CONTINUE AND TURN RIGHT INTO P274, COI	K FROM VRYHEID PLAZ	A TAXI RANK IN VRYHEID INTO STRETCH CRESCENT ROAD, TURN (ATHI POST OFFICE AND CONTINUE TO MSAHWENI STORE TAXI
12.2	RANK AND RET			
	FROM RAILWAY STREET, LEFT I PASSING GREY STREET, INTO D	NTO JOUBERT STREET, THEN RIGHT AGAIN I LINGSTAD THEN RIGHT TO 761 PASSING BAL E VILLIERS, INTO WANDERERS STREET,TAX	SCENT, TO CHURCH ST INTO PIENAAR STREET FOUR TO JOIN N3 PASS	& WOLMARANS) REET, INTO B4 AND TURN RIGHT INTO N11 INTO LAINGSNEK , IN VOLKRUST, THEN CONTINUE WITH B 2 PAST STANDERTON, SING HEIDELBERG TURN LEFT TO M2 WEST,TURN INTO RISSIK URG, AND RETURN USING THE SAME ROUTE
12.3	FROM VRYHEID PASS GLENCOE	2207J52202DH10121011 - VRYHEID TO LADYSMITH FROM VRYHEID PLAZA TAXI RANK INTO CHURCH STREET AND JOIN R94 WITH BECOME R33 CONTINUE WITH SAME ROAD PASS DUNDEE JOIN R602 PASS GLENCOE, CONTINUE WITH THE SAME ROAD AND JOIN N11 AND CONTINUE WITH THE SAME ROAD UNTIL REACHING LADYSMITH TAXI RANK, AND RETURN USING THE SAME ROUTE		
12.4		0176473 - VRYHEID TO JOHANNESBURG		
	PROCEED WITH BETHAL AND JO	I R33 AND TURN LEFT INTO N2 CONTINUE WIT DIN N17,CONTINUE AND PASS LEANDRA, PRO INTO RISSIK STREET, INTO DE VILLIERS INTO	TH N2 INTO PIET RETIE CEED WITH N17, PASS	89 TURN LEFT INTO P34/4 CONTINUE WITH PAULPIETERSBURG F CONTINUE WITH N2 INTO ERMELO, CONTINUE WITH N2 PASS SPRINGS PASS TOLL GATE AND JOIN N8 PROCEED WITH N3 JOIN T TAXI RANK IN JOHANNESBURG RETURN JOURNEY SAME AS
12.5	2207J52100FK10	0047693 - VRYHEID PLAZA TAXI RANK TO NON	NGOMA	
				ITO R66, CONTINUE WITH THE SAME ROAD, TURN RIGHT INTO R618 INTO NONGOMA TAXI RANK AND RETURN USING THE SAME
12.6	2100M12206YW	10047695 - VRYHEID PLAZA TAXI RANK TO MA	AHLABATHINI	
	TURN RIGHT IN	TO MAHLABATHINI THEN PROCEED TO MASH	IONA TAXI RANK AND R	ME ROAD TURN LEFT INTO R66 AND CONTINUE WITH R66, THEN ETURN USING THE SAME ROUTE
12.7	FROM VRYHEID ROAD, PASS ME		CH CRESCENT, TURN LE	EFT INTO EAST STREET INTO 184 AND CONTINUE WITH THE SAME DTURN RIGHT INTO EMPANGENI TAXI RANK AND RETURN.
12.8	2100M12206LS1	0047697 - VRYHEID PLAZA TAXI RANK TO DUI	RBAN	
	GINGINDLOVU T TURN RIGHT IN UMGENI ROAD	FROM VRYHEID PLAZA TAXI RANK LEFT INTO EAST STREET INTO R34 AND CONTINUE ALONG R34, PASS MELMOTH JOINING R66, PASS ESHOWE, PASS GINGINDLOVU TILL JOIN N2 PROCEED ALONG N2, PASS BALLITO THEN CONTINUE ALONG THE COAST THEN TURN LEFT INTO UMGENI ROAD AND TURN RIGHT INTO LEOPARD STREET THEN JOIN BEREA ROAD, CONTINUE INTO NEW MARKET TURN INTO OLD FORT ROAD THEN TURN LEFT INTO UMGENI ROAD AGAIN INTO NEW DURBAN STATION TAXI RANK AND RETURN. RETURN JOURNEY: SAME AS FORWARD JOURNEY		
12.9	2100M12100HB1	0047698 - VRYHEID PLAZA TO PONGOLA		
		PLAZA TAXI RANK INTO STRETCH CRESCEN I LEFT INTO N2 AND PROCEED UNTIL REACH), CONTINUE ALONG R69, PASS LOUWSBURG, CONTINUE ALONG NK, AND RETURN.
		IEY: SAME AS FORWARD.		
12.10		0047699 - VRYHEID PLAZA TO PAULPIETTERS		
	AND TURN RIGH	PLAZA TAXI RANK INTO STRETCH CRESCEN IT INTO PAULPIETTERSBURG TAXI RANK.	IT ROAD, TURN LEFT IN	ITO F69, TURN LEFT INTO P34/4, CONTINUE WITH THE SAME ROAD
	RETURN.			
	RIGHT INTO PA	PLAZA TAXI RANK, INTO CHURCH STREET, T JLPIETTERSBURG TAXI RANK AND RETURN. IEY: SAME AS FORWARD JOURNEY.		ET STREET, JOIN 133, CONTINUE WITH THE SAME ROAD AND TURN
12.11	2100M121004P1	0047700 - VRYHEID PLAZA TAXI RANK TO DU	INDEE.	
		PLAZA TAXI RANK, TURN RIGHT INTO CHURG RN RIGHT INTO DUNDEE TAXI RANK AND RET		ALONG CHURCH STREET, JOIN 184 BECOMING R33, INTO AND
	RETURN JOURN	EY: SAME AS FORWARD JOURNEY.		

		transport Department: Transport Province of KwaZulu-Natal	GAZETTE LGKZNG06-2022-MAY REGION: ALL
12.12	2207J52207GY10	121010 - VRYHEID TO NQUTHU.	
		TAXI RANK INTO CHURCH STREET AND JOIN WITH THE SAME ROAD AND TURN LEFT INTO	R34,CONTINUE WITH THE SAME ROAD AND TURN LEFT AT BLOOD RIVER INTO NQUTHU TAXI RANK.
	RETURN JOURN	EY: SAME AS FORWARD JOURNEY.	
FROM VRYHEID PLAZA TAXI RANK INTO CHURCH STREET THEN TURN LEFT INTO EAST STREET AND JOIN 184 CONTINUE WITH THE S TURN RIGHT INTO P463 CONTINUE WITH THE SAME ROAD INTO EMONDLO AND CONTINUE PASS MONDLO AND TURN LEFT INTO 154 THE SAME ROAD AND TURN LEFT INTO NQUTHU TAXI RANK.			TO EMONDLO AND CONTINUE PASS MONDLO AND TURN LEFT INTO F54 CONTINUE WITH
	RETURN JOURN	EY SAME AS FORWARD JOURNEY.	
12.13	12.13 2207J52207EP10121012 - VRYHEID TO NKANDLA.		
	FROM VRYHEID PLAZA TAXI RANK INTO CHURCH STREET, AND JOIN 184, CONTINUE WITH THE SAME ROAD AND TURN LEFT INTO 1954 AT BLOODRIVER, CONTINUE WITH THE SAME ROAD AND TURN RIGHT INTO FORT LUWIS, CONTINUE WITH THE SAME ROAD AND TURN RIGHT INTO FORT LUWIS, CONTINUE WITH THE SAME ROAD AND TURN RIGHT INTO FORT LUWIS, CONTINUE WITH THE SAME ROAD AND TURN RIGHT INTO FORT LUWIS, CONTINUE WITH THE SAME ROAD AND TURN RIGHT INTO FORT LUWIS, CONTINUE WITH THE SAME ROAD AND TURN RIGHT INTO FORT LUWIS, CONTINUE WITH THE SAME ROAD AND TURN RIGHT INTO FORT LUWIS, CONTINUE WITH THE SAME ROAD AND TURN RIGHT INTO FORT LUWIS, CONTINUE WITH THE SAME ROAD AND TURN RIGHT INTO FORT LUWIS, CONTINUE WITH THE SAME ROAD AND TURN RIGHT INTO FORT LUWIS, CONTINUE WITH THE SAME ROAD AND TURN RIGHT INTO FORT LUWIS, CONTINUE WITH THE SAME ROAD AND TURN RIGHT INTO FORT LUWIS, CONTINUE WITH THE SAME ROAD UNTIL NKANDLA TAXI RANK.		
RETURN JOURNEY: SAME AS FORWARD JOURNEY.			
12.14	2100M12100F510	0047694 - VRYHEID PLAZA TAXI RANK TO NE	VCASTLE.
	FROM VRYHEID TAXI RANK INTO CHURCH STREET,INTO R3 TURN RIGHT AT BLOOD RIVER, PASS UTRCHT, THEN TURN LEFT INTO R3 THEN TURN RIGHT AND JOINING ALLEN STREET, PROCEED INTO NEWCASTLE TAXI RANK AND RETURN.		
	RETURN JOURN	EY: SAME AS FORWARD JOURNEY.	
12.15	34/4 BECOMES M LEFT TO N 2, BE	/ARSHALK STREET, BECOMES HOOG STREE COMES CHURCH STREET WHEN ENTERING NK AND RETURN ON THE SAME ROUTE.	LEFT TO KERK STREET, KERK BECOMES STRETCH CRESCENT, LEFT TO R9, LEFT TO P T, TURN RIGHT TO R33, PASS PAUL PIETERSBURG, AND CONTINUE ALONG R33, TURN PIET RETIEF, OFF RAMP AND TURN LEFT TO BRAND STREET AND TURN RIGHT TO PIET
	FROM VRYHEID HOOG STREET,	TAXI RANK TURN RIGHT TO KERK STREET, I RIGHT TO R33, PASS PAUL PIETERSBURG, L	RIGHT TO EMMETT STREET, BECOMES R33, LEFT TO MARSHALK STREET, BECOMES EFT TO N2, BECOMES CHURCH STREET WHEN ENTERING PIET RETIEF, OFF RAMP AND ETIEF TAXI RANK AND RETURN ON THE SAME ROUTE.

1		transport		GAZETTE		
2		Transport		LGKZNG06-2022-MAY		
-		Province of KwaZulu-Natal		REGION: ALL		
1)	Application Nur	nber: APP0140199	2)	Gazette Number: LGKZNG06-2022-MAY		
3)	Applicant: HS Z		4)	Applicant Address: P. BOX 122		
	ID NO. 65091558 Association: IZI	NGOLWENI TAXI OWNERS ASSOCIATION		IZINGOLWENI 4260		
5)	Existing Licence ID NO. NOT APP	e Holder: NOT APPLICABLE PLICABLE	6)	Existing Licence Holder Address: NOT APPLICABLE		
7)	Type of applicat	tion: NEW OPERATING LICENCE	8)	Operating Licence Number: NOTAVAILABLE		
9)	Vehicle Type: M	INIBUS	10)	1 X 15 (SEATED) + 0 (STANDING)		
11)	Region: UGU-O	GWINI				
12.1	21008S21004R10	0050684 - IZINGOLWENI TO DURBAN				
		ED TAXI RANK IN IZINGOLWENI, TURN LEFT INTO N2-22, D, LOAD AND RETURN ALONG THE FORWARD ROUTE II		EFT INTO M4. PROCEED ALONG M4 TO DURBAN APPROVED TAXI		
12.2	21008S21008S00	0050687 - IZINGOLWENI TO EDEN STORE				
	FROM IZINGOLV REVERSE.	FROM IZINGOLWENI TAXI RANK TAKE F284 TO EDEN STORE APPROVED TAXI RANK. OFFLOAD, LOAD AND RETURN ALONG THE FORWARD ROUTE IN REVERSE.				
12.3	21008S21008S0	0050709 - IZINGOLWENI RURAL TO HARDING				
	FROM IZINGOLV FORWARD ROU		ED ALONG N2-22 INTO HARDING TAXI RANK.OFFLOAD, LOAD AND RETURN ALONG THE			
12.4	21008S21008S00	0050719 - IZINGOLWENI TO MARGATE				
	FROM IZINGOLV	VENI TAXI RANK TAKE P284 AND TURN LEFT TO P732 AI	ND STRAIGH	T TO MARGATE TAXI RANK AND RETURN ALONG THE SAME ROUTE.		
12.5		0050732 - FROM IZINGOLWENI TAXI RANK TAKE P284, T THE FORWARD ROUTE IN REVERSE.	URN LEFT TO	D P57 ROAD AND INTO BIZANA TAXI RANK. OFFLOAD, LOAD AND		
12.6	21008S21008S00	0050736 - IZINGOLWENI TO ORIBI FLATS				
	FROM IZINGOLV	VENI TAXI RANK TURN TO N2-22 ORIBI FLATS AND RET	JRN ALONG	THE SAME ROUTE.		
12.7	21008S21008S00	0050769 - IZINGOLWENI TO THONJENI / MAHLABATHIN	l.			
	FROM IZINGOLV	VENI TAXI RANK, TURN LEFT TO N2-22, TURN RIGHT TO	D860 TO TH	ONJENI / MAHLABATHINI AND RETURN ALONG THE SAME ROUTE.		
12.8	21008S21008S00	0050773 - IZINGOLWENI TO THUNGWA TAXI RANK.				
		VENI TAXI RANK TURN LEFT TO №-22, TURN RIGHT TO TE IN REVERSE.	D1084 TO TH	UNGWA TAXI RANK. OFFLOAD, LOAD AND RETURN ALONG THE		
12.9	21008S2100HE1	0050765 - IZINGOLWENI TO PORT SHEPSTONE TAXI RA	NK.			
	FROM IZINGOLV THE SAME ROU		STRAIGHT T	HROUGH TO PORT SHEPSTONE TAXI RANK AND RETURN ALONG		
12.10	22064C2206LS10	0050681 - IZINGOLWENI TO CHIBINI				
		ED TAXI RANK IN IZINGOLWENI TURN RIGHT INTO F284, 3 THE FORWARD ROUTE IN REVERSE.	INTO N2,TUR	N LEFT INTO P58, TO CHIBINI TAXI RANK. OFF LOAD, LOAD AND		
12.11	2209WC2209WC	00050609 - IZINGOLWENI TO GCILIMA BAMBULA				
		ED TAXI RANK IN IZINGOLWENI, INTO F284. PROCEED A GCILIMA TAXI RANK, OFFLOAD, LOAD AND RETURN ALI		NTO APPROVED TAXI RANK BAMBULA TAXI RANK, TURN LEFT TO RWARD ROUTE IN REVERSE.		
12.12		12 - FROM OSIZWENI TAXI RANK OB1 STREET LEFT INT ALL TAXI RANK AND RETURN.	O P483,TURI	N LEFT JOINING N11 ROAD, TURN RIGHT ALLEN STREET, TURN TO		

	transport Department: Transport Province of KwaZulu-Natal		GAZETTE LGKZNG06-2022-MAY REGION: ALL	
1)	Application Number: APP0140229	2)	Gazette Number: LGKZNG06-2022-MAY	
3)	Applicant: GL NGUBANE ID NO. 5904080611088 Association: GLENWOOD TAXI ASSOCIATION	4)	Applicant Address: 1834 TAMBOVILLE GLENWOOD PIETERMARITZBURG 3201	
5)	Existing Licence Holder: NOT APPLICABLE ID NO. NOT APPLICABLE	6)	Existing Licence Holder Address: NOT APPLICABLE	
7)	Type of application: NEW OPERATING LICENCE	8)	Operating Licence Number: LGKZN0403001558	
9)	Vehicle Type: MINIBUS TAXI	10)	1 X 9-16 (SEATED) + 0 (STANDING)	
11)	Region: UMGUNGUNDLOVU			
12.1	22068T22068T00051996 - TAMBOVILLE TERMINUS TO FREEDOM SQUARE TERMINUS NO2 PMB. INWARD ROUTE. FROM TAMBOVILLE TERMINUS INTO GL11-18,G11-19, INTO GL11-41,G11-35, INTO GL11-39 INTO GL1-31 ONTO BISHOPSTOWE ROAD INTO MANNING AVENUE RIGHT INTO EAST STREET, LEFT INTO CHURCH STREET, TO FREEDOM SQUARE TERMINAS NO2. OUTWARD ROUTE. FROM FREEWAY SQUARE TERMINUS NO2 INTO OLD MARKET STREET LEFT INTO LONG MARKET STREET, LEFT INTO MURPHY STREET, RIGHT INTO CHURCH STREET, RIGHT INTO EAST STREET, LEFT INTO MANNING AVENUE INTO BISHOPSTOWE ROAD, INTO GL11-31,GL11-41,GL11-31,GL11- 19, TO TAMBOVILLE TERMINUS AT GL11-18			
12.2	22068T22068T00051998 - GLENWOOD TERMINUS - LES V/	AN WYK TO FREEDOM SQL	IARE NO 2 PMB.	
	INWARD ROUTE. FROM GLENWOOD TERMINUS ON LES VAN WYK INTO BISHOPSTOWE ROAD INTO MANNING AVENUE RIGHT INTO EAST STREET, LEFT INTO CHURCH STREET, TO FREEDOM SQUARE TERMINUS NO.2. OUTWARD ROUTE. FROM FREEDOM SQUARE TERMINUS NO.2 INTO OLD MARKET STREET LEFT INTO LONG MARKET STREET, LEFT INTO MURPHY STREET, RIGHT INTO CHURCH STREET, RIGHT INTO EAST STREET, LEFT INTO MANNING AVENUE INTO BISHOPSTOWE ROAD TO TERMINUS AT LES VAN WYK, GLENWOOD.			

		transport Department: Transport Province of KwaZulu-Natal		GAZETTE LGKZNG06-2022-MAY REGION: ALL	
1)	Application Num	nber: APP0140230	2)	Gazette Number: LGKZNG06-2022-MAY	
3)	Applicant: GL No ID NO. 59040806 Association: GL		4)	Applicant Address: 1834 THAMBOVILLE GLENWOOD PIETERMARITZBURG 3201	
5)	Existing Licence ID NO. NOT APP	• Holder: NOT APPLICABLE LICABLE	6)	Existing Licence Holder Address: NOT APPLICABLE	
7)	Type of applicat	ion: NEW OPERATING LICENCE	8)	Operating Licence Number: LGKZN0403000997	
9)	Vehicle Type: MI		10)	1 X 9-16 (SEATED) + 0 (STANDING)	
11)	Region: UMGUN	GUNDLOVU			
12.1	22068T22068T00051996 - TAMBOVILLE TERMINUS TO FREEDOM SQUARE TERMINUS NO2 PMB. INWARD ROUTE. FROM TAMBOVILLE TERMINUS INTO GL11-18,G11-19, INTO GL11-41,G11-35, INTO GL11-39 INTO GL1-31 ONTO BISHOPSTOWE ROAD INTO MANNING				
	AVENUE RIGHT	NTO EAST STREET, LEFT INTO CHURCH STREET, T	O FREEDOM SQ	UARE TERMINAS NO2.	
	OUTWARD ROU	ſE.			
	CHURCH STREE	FROM FREEWAY SQUARE TERMINUS NO2 INTO OLD MARKET STREET LEFT INTO LONG MARKET STREET, LEFT INTO MURPHY STREET, RIGHT INTO CHURCH STREET, RIGHT INTO EAST STREET, LEFT INTO MANNING AVENUE INTO BISHOPSTOWE ROAD, INTO GL11-31,GL11-35,GL11-41,GL11-31,GL11-19, TO TAMBOVILLE TERMINUS AT GL1-18			
12.2	22068T22068T00	051998 - GLENWOOD TERMINUS - LES VAN WYK TO	FREEDOM SQU	ARE NO2 PMB.	
	INWARD ROUTE				
		FROM GLENWOOD TERMINUS ON LES VAN WYK INTO BISHOPSTOWE ROAD INTO MANNING AVENUE RIGHT INTO EAST STREET, LEFT INTO CHURCH STREET, TO FREEDOM SQUARE TERMINUS NO2.			
	OUTWARD ROU	ſE.			
	FROM FREEDOM SQUARE TERMINUS NO.2 INTO OLD MARKET STREET LEFT INTO LONG MARKET STREET, LEFT INTO MURPHY STREET, RIGHT INTO CHURCH STREET, RIGHT INTO EAST STREET, LEFT INTO MANNING AVENUE INTO BISHOPSTOWE ROAD TO TERMINUS AT LES VAN WYK, GLENWOOD.				

		transport Department: Transport Province of KwaZulu-Natal		GAZETTE LGKZNG06-2022-MAY REGION: ALL		
4	Application Num	nber: APP0140241		Gazette Number: LGKZNG06-2022-MAY		
1) 3)	Applicant: ME N ID NO. 84102854	IADONDA	2) 4)	Applicant Address: 1333 MATHONSI DRIVE IMBALI UNIT 3 PIETERMARITZBURG 3201		
5)	Existing Licence ID NO. 55042352	9 Holder: MA MADONDO 248081	6)	Existing Licence Holder Address: 1333 MATHONSI ROAD UNIT 3 IMBALI PMB 3201		
7)	Type of applicat	ion: DECEASED TRANSFER	8)	Operating Licence Number: LGKZN0403000147		
9) 11)	Vehicle Type: M Region: UMGUN	INIBUS	10)	1 X 15 (SEATED) + 0 (STANDING)		
12.1	22068T22068T00	137067 - WILLOWFONTEIN TO SLATTER STREET - F	PMB			
	TO (DESTINATIO ROUTE: WILLOV LANGALIBALELE	WILLOWFONTEIN TAXI TERMINUS-WILLOWFONTEII N): SLATTER STREET TAXI TERMINAL (KP@023) /FONTEIN.N48,UNNAMED ROAD,UNNAMED ROADN4 ;, RETIEF, PIETERMARITZ SLATTER.) 'EIN, F.J.SITHOLE. SUTHERLAND MOSES MABHIDA (EDENDALE),		
	TO (DESTINATIO	SLATTER STREET TAXI TERMINAL (KP@023) IN): WILLOWFONTEIN TAXI TERMINUS-WILLOWFON ITZ, PINE, MOSES MABHIDA (EDENDALE, SUTHERLA				
	A: PIETERMARIT WILLOWFONTEI B:PIETERMARIZ C: PIETERMARIT WILLOWFONTEI RESTRICTIONS ALONG WILLOW THE LOADING C	ALTERNATIVE ROUTING: OUTBOUND A: PIETERMARITZ, WEST STREET BUS/TAXI STATION, WEST, JABU NDLOVU (LOOP)MOSES MABHIDA (EDENDALE), SUTHERLAND, F.J.SITHOLE, WILLOWFONTEIN B:PIETERMARITZ, WEST STREET BUS/TAXI STATION, WEST BURGER, MOSES MABHIDA (EDENDALE SUTHERLAND, F.J.SITHOLE WILLOWFONTEIN C: PIETERMARITZ, WEST STREET BUS/TAXI STATION, WEST PRINCE ALFRED, CAMPSDRIFT, MOSES MABHIDA (EDENDALE) SUTHERLAND, F.J.SITHOLE WILLOWFONTEIN RESTRICTIONS: ALONG WILLOWFONTEIN ROAD AND F.J. SITHOLE ROAD (FROM N10 TO SUNDERLAND ROAD), ONLY OFF-LOADING OF PASSENGERS IS PERMITTED. THE LOADING OF PASSENGERS ALONG THIS SECTION OF THE ROUTE IS NOT PERMITTED. SPECIAL CONDITIONS: DISPUTES AGAINST WILLOWFONTEIN TAXI ASSOCIATION:NONE.				
12.2	22068T22068T00	137068 - WILLOWFONTEIN TO SLATTER STREET - P	мв			
	PHUPHA INBOUND: FROM (ORIGIN): WILLOWFONTEIN TAXI TERMINUS - WILLOWFONTEIN/ Z356 (KPE0061) TO: (DESTINATION): SLATTER STREET TAXI TERMINAL (KP@023) ROUTE: WILLOWFONTEIN, Z211 RETURN Z211, WILLOWFONTEIN, F.J.SITHOLE, SUTHERLAND, MOSES MABHIDA (EDENDALE), LANGALIBALELE (LONGMAKERT), RETIEF, PIETERMARITZ, SLATTER. OUTBOUND: FROM (ORIGIN): SLATTER STREET TAXI TERMINAL (KP@023) TO (DESTINATION): WILLOWFONTEIN TAXI RANK TERMINUS - WILLOWFONTEIN/Z356 (KPE0061) ROUTE: PIETERMARITZ, PINE, MOSES MABHIDA (EDENDALE), SUTHERLAND, F.J. SITHOLE, WILLOWFONTEIN. ALTERNATIVE ROUTING: OUTBOUND					
	WILLOWFONTEI B: PIETERMARIT C: PIETERMARIT	A: PIETERMARITZ, WEST STREET BUS/TAXI STATION, WEST, JABU NDLOVU (LOOP), MOSES MABHIDA (EDENDALE), SUTHERLAND, F.J.SITHOLE, WILLOWFONTEIN. B: PIETERMARITZ, WEST STREET BUS/TAXI STATION, WEST, BURGER, MOSES MABHIDA (EDENDALE), SUTHERLAND, F.J.SITHOLE, WILLOWFONTEIN. C: PIETERMARITZ, WEST STREET BUS/TAXI STATION, WEST, PRINCE ALFRED, CAMPDRIFTT, MOSES MABHIDA (EDENDALE) SUTHERLAND F.J.SITHOLE, WILLOWFONTEIN.				
		FONTEIN ROAD AND F.J.SITHOLE AND F.J.SITHOLE THE LOADING OF PASSENGERS ALONG THIS SECTI		0 TO SUTHERLAND ROAD), ONLY OFF-LOADING OF PASSENGERS		
12.3	_	137069 - WILLOWFONTEIN TO SLATTER STREET - F				
	TO (DESTINATIC MOSES MABHID OUTBOUND: FROM (ORIGIN): TO (DESTINATIC (EDENDALE), SU ALTERNATIVE R OUTBOUND A: PIETERMARIT WILLOWFONTEI B: PIETERMARIT WILLOWFONTEI WILLOWFONTEI WILLOWFONTEI	TOMU INBOUND: FROM (ORIGIN): WILLOWFONTEIN TAXI TERMINUS - WILLOWFONTEIN/Z356 (KPE0061) TO (DESTINATION): SLATTER STREET TAXI TERMINAL (KP@023) ROUTE: Z356, Z371, Z381, V359, Z356, WILLOWFONTEIN, F.J.SITHOLE, SUTHERLAND, MOSES MABHIDA (EDENDALE), LANGALIBALELE (LONGMARKET), RETIEF, PIETERMARITZ, SLATTER OUTBOUND: FROM (ORIGIN): SLATTER STREET TAXI TERMINAL (KP@023) TO (DESTINATION): WILLOWFONTEIN TAXI TERMINUS - WILLOWFONTEIN/Z356 (KPE0061) ROUTE: PIETERMARITZ, PINE, MOSESE MABHIDA (EDENDALE), SUNDERLAND, F.J.SITHOLE WILLOWFONTEIN ALTERNATIVE ROUTING: OUTBOUND A: PIETERMARITZ, WEST, STREET BUS/ TAXI STATION, WEST, JABU NDLOVU (LOOP) MOSES MABHIDA (EDENDALE), SUTHERLAND, F.J.SITHOLE WILLOWFONTEIN B: PIETERAMARITZ, WEST STREET BUS/ TAXI STATION, WEST, JABU NDLOVU (LOOP) MOSES MABHIDA (EDENDALE), SUTHERLAND, F.J.SITHOLE WILLOWFONTEIN B: PIETERAMARITZ, WEST STREET BUS/ TAXI STATION, WEST, PRINCE ALFRED, CAMPDRIFT, MOSES MABHIDA (EDENDALE)SUTHERLAND, F.J.SITHOLE, WILLOWFONTEIN C: PIETERMARITZ, WEST STREET BUS/ TAXI STATION, WEST, PRINCE ALFRED, CAMPDRIFT, MOSES MABHIDA (EDENDALE)SUTHERLAND, F.J.SITHOLE, WILLOWFONTEIN C: PIETERMARITZ, WEST STREET BUS/ TAXI STATION, WEST, PRINCE ALFRED, CAMPDRIFT, MOSES MABHIDA (EDENDALE)SUTHERLAND, F.J.SITHOLE, WILLOWFONTEIN C: PIETERMARITZ, WEST STREET BUS/ TAXI STATION, WEST, PRINCE ALFRED, CAMPDRIFT, MOSES MABHIDA (EDENDALE)SUTHERLAND, F.J.SITHOLE WILLOWFONTEIN				
		THE LOADING OF PASSENGERS ALONG THIS SECTION		TO SUNTHERLAND ROAD) ONLY OFF-LOADING OF PASSENGERS TE IS NOT PERMITTED.		

		transport		GAZETTE
QZ		Department:	L	GKZNG06-2022-MAY
		Transport	_	
	State -	Province of KwaZulu-Natal	F	REGION: ALL
12.4	22068T22068T00	137070 - WILLOWFONTEIN TO SLATTER STRI	ET - PMB	
	FROM WILLOWF	N TAXI TERMINUS / Z356 (KPE0061) TO SLATT ONTEIN TAXI TERMINUS N48, Z255,Z248, WILI E (LONGMARKET, RETIEF, PIETERMARITZ, SL	OWFONTEIN, F.J.SITHOLE, SUNDERLAND, MO	DSES MABHIDA (EDENDALE),
	OUTBOUND.			
		STREET TAXI TERMINAL (KP@023)ROUTE: P N TAXI TERMINUS.	ETERMARITZ, PINE, MOSES MABHIDA (EDENI	DALE) SUTHERLAND, F.J.SITHOLE,
	ALTERNATIVE R	OUTING.		
	OUTBOUND.			
A. PIETERMARITZ, WEST STREET BUS/TAXI STATION, WEST, JABU NDLOVU, WEST, JABU NDLOVU(LOOP), MOSES MABHIDA (EDENDALE) SU F.J.SITHOLE,WILLOWFONTEIN, 2248, 2272, 2255, N48, WILLOWFONTEIN B. PIETERMARITZ, WEST STREET BUS / TAXI STATION, WEST BURGER, MOSES MABHIDA (EDENDALE, SUTHERLAND, F.J. SITHOLE, WILLOW 2248, 2272, 2255, N48, WILLOWFONTEIN. C. PIETERMARITZ, WEST STREET BUS/TAXI STATION, WEST, PRINCE ALFRED, CAMPSDRIFT, MOSES MABHIDA (EDENDALE)SUTHERLAND, I WILLOWFONTEIN.				THERLAND, F.J. SITHOLE, WILLOWFONTEIN,
	PERMITTED.THE			LOADING OF PASSENGERS IS
12.5	22068T22068T00	137066 - WILLOWFONTEIN TO SLATTER STRE	EET - PMB	
	KHUZWAYO INBOUND:			
	FROM WILLOWF	ONTEIN TAXI TERMINUS / Z356 (KPE0061) TO	SLATTER STREET TAXI TERMINAL(KP0023).	
		ONTEIN, Z248, Z290 RETURN Z290, Z248,WILL RETIEF, PIETERMARITZ, SLATTER.	OWFONTEIN F.J. SITHOLE, SUTHERLAND, MC	SES MABHIDA (EDENDALE) LANGALIBALELE
	OUTBOUND.			
	FROM SLATTER	STREET TAXI TERMINAL(KPC0023) TO WILLO	WFONTEIN TAXI TERMINUS / Z356 (KPE0061).	
	FROM SLATTER	STREET, PIETERMARITZ, PINE, MOSES MAB	HIDA (EDENDALE) SUTHERLAND, F.J. SITHOLE	E, WILLOWFONTEIN.
	ALTERNATIVE R	OUTING.		
	OUTBOUND.			
	WILLOWFONTEI B. PIETERMARIT	N IZ, WEST STREET BUS/TAXI STATION, WEST IZ, WEST STREET BUS/TAXI STATION, WEST	JABU NDLOVU (LOOP) MOSES MABHIDA (EDE BURGER, MOSES MABHIDA (EDENDALE),S U PRINCE ALFRED, CAMPDRIFT, MOSES MABH	THERLAND, F.J. SITHOLE, WILLOWFONTEIN
	PASSENGERS IS		HOLE ROAD (FROM10HOO ON SUTHERLAND S ALONG THIS SECTION OF THE ROUTE IS NO TAXI ASSOCIATION.	

PROVINCIAL NOTICE 248 OF 2022

KWAZULU-NATAL DEPARTMENT OF ECONOMIC DEVELOPMENT, TOURISM AND ENVIRONMENTAL AFFAIRS

NOTICE OF APPLICATION FOR A SEASHORE LEASE FOR A FIBRE-OPTIC SUB-MARINE CABLE TERMINATING AT AMANZIMTOTI, LODGED IN TERMS OF SECTION 3(5) OF THE SEASHORE ACT, 1935

I, Ravigasen Ranganathan Pillay, in my capacity as Member of the Executive Council for Economic Development, Tourism and Environmental Affairs in KwaZulu-Natal, and in terms of section 3(5) of the Seashore Act, 1935 (Act No. 21 of 1935), hereby give notice of the application lodged by Liquid Telecom South Africa (Pty) Ltd, to lease a portion of the seashore terminating at Pipeline Beach, Amanzimtoti, for the installation and operation of the T3 sub-marine fibre-optic telecommunications cable, which application can be accessed in electronic format on the website https://acerafrica.co.za/current-projects-5-2/.

I invite members of the public to provide comments and make submissions with regard to the application submitted before a decision is made on the application, provided that all comments and submissions have to be received within 30 days of publication of this notice.

Any queries, including requests of copies of the application made by Liquid Telecom South Africa, can be directed to Mr. Omar Parak at email: <u>omar.parak@kznedtea.gov.za</u> or telephone 082 330 2136.

Done under my Hand at ______ Our CAA_____ on this 2.3 day of _______ Two Thousand and Twenty-two

MR R.R. PILLAY, MPL. Member of the KwaZulu-Natal Executive Council responsible for environmental affairs

PROVINCIAL NOTICE 249 OF 2022



UBUHLEBEZWE MUNICIPALITY

GENERAL RATES

General Rates and Refuse Tariffs 2022/2023

Introduction

This notice serves the confirmation of General Rates Assessment for the Financial Year 2022/2023.

The General Rates assessments are based on the Local Government: Municipal Property Rates Act, 2004 (MPRA) (Act No. 6 of 2004) taking into consideration the application of the Municipal Property Rates Regulations as amended.

Regulations categorize rates ratio-based applications which are below listed:

Category

Rates Ratio in Relation with Residential Property

Residential Property	1:1
Agriculture Property	1: 0.25
Public Serv. Purposes Prop	1: 0.25
Public Benefit Organization Prop	1: 0.25

This rates ratio applied on all general rated property as per MPRA and MPRR determined by the Minister for Cooperative Governance and Traditional Affairs, in concurrency with the Minister of Finance.

In determination of the General Rates Tariffs applicable for the 2022/2023 financial year, the following factors have been accounted:

- > Inflation Parameters,
- > Expected shortfall on Operational Budget,
- > Non-Payments of said General Rates and
- > Credit Control policy applicable on defaulters.

Recommendations

The following table reflects the 5% increase in the General Rates assessments from 2021/2022 to 2022/2023 financial years respectively.



GENERAL RATES

General Rates and Refuse Tariffs 2022/2023

DESCRIPTION	TARIFF	PROPOSED	GENERAL	PHASING-IN
	2021/2022	TARIFF	REBATE	REBATE
		2022/2023		
Residential	0.0198	0.0207	Nil	Nil
Public Services Purposes	0.0202	0.0212	20%	Nil
Properties				
Vacant Land	0.0202	0.0212	Nil	Nil
Agricultural	0.0049	0.0051	50%	Nil
Public Service Infrastructure	Exempt on	Exempt on	Exempt on	Exempt on
	rates	rates	rates	rates
Rural Settlement/Ingonyama	0.0049	0.0051	50%	Nil
Trust Land				
Commercial	0.0202	0.0231	Nill	Nil
Industrial	0.0212	0.0222	Nill	Nil
Mining	0.0224	0.0235	Nil	Nil
Special purpose/Place of	Exempt on	Exempt on	Exempt on	Exempt on
Worship	rates	rates	Rates	Rates

THE IMPERMISSIBLE RATES

- 1. Municipality does not levy rates on the first **R55,000** of the market value of property assigned to the catagories below:
 - Residential Properties only.
 - R 15 000 impemissible rate plus and additional R 40 000
- 2. The Municipality does not levy rates on the first **R15 000** of the market value of property assigned to:
 - Commercial, Vacant land, Agricultural, Communal Land, mining and Industrial properties. NB: The additional rebate of not levying rates on the additional first R40 000 of the property value does NOT apply to these categories.
- 3. Public service purposes properties/State Owned property, the first 30% of the market value.

SECONDARY REBATE



GENERAL RATES

General Rates and Refuse Tariffs 2022/2023

Pensioners who wish to be granted with pensioners' rebate must make an application in a prescribed form, which is available at the front office by the cashier. This applications must be returned on the last day of April each year.

Secondary Rebates apply as follows:

Pensioners whose income	R0	- R 3,780.00 Rebate 100%
	R 3,781.0	00 – R5,000.00 Rebate 20%

Farmers Rebate : All farmers who are contributing to the farm workers will receive an additional rebate of up to 20% depending on the Council approval. The following must be provided to the farm community as the basic need in order for the farmer to be assessed and qualify:

> Electricity, Water, Firewood, House, Schools and Sports facilities.

GENERAL

- 1. Rates will be payable in twelve (12) monthly equal instalments with the first instalment being due at the end of August and the last instalment payable by end of July.
- 2. The municipality will, by resolution, practise the following payment priority split, 85% will go to Rates, 12% to Refuse Removal and 3% to fire services.
- 3. The municipality has opted not to charge interest and penalties on all accounts that remain unpaid at the end of July each year in quest to encourage payment and reduce debt for the two following financial years, 2021/2022 and 2022/2023 respectively, up to the end of the current valuation roll.
- 4. Legal actions for all account holder with overdue account that are three (3) months and older will be taken and even be blacklisted until the account is settled.
- 5. Copy of the resolution and proposed amendments are available from the Municipal Offices during office hours.

Indigent Support Grant

Any person who **is 18 years of age and older** may apply for indigent support grant, who currently owes monies to the municipality, is the full time occupant or owner of the registered property in the municipality valuation roll and has a **Gross Income of R3,780**.

Child headed households may also apply for indigent support grant. See the Indigent Policy for further enquieries.

Further contact the Finance Department Accounts Section.



GENERAL RATES

General Rates and Refuse Tariffs 2022/2023

Refuse Tariffs 2022/2023

Category	Monthly
Households- Stuartstown	R 159.20
Households- Fairview	R 32.30
Fire Services	R 8.20
Business – Large	R 3,192.70
Business – Small	R 1,095.60

HIRE OF HALLS

	Peace	Soweto Hall	Jolivet	Highflats	Other Halls
	Initiative Hall		Hall	Hall	
Mar dalla an	-	D2 400 00	D4 575 00	D2 400 00	D 420 00
Weddings	R3 150.00	R2 100.00	R1 575.00	R2 100.00	R 420.00
Funerals/Church	R2 100.00	R1 470.00	R1 260.00	R1 575.00	R 420.00
Other celebrations	R3 150.00	R2 100.00	R1 575.00	R2 100.00	R 420.00
Meetings	R1 575.00	R 840.00	R 630.00	R1 365.00	R 420.00
Refundable	R2 100.00	R1 260.00	R 315.00	R 630.00	R 315.00
Deposit- Halls					
Main Boardrooms	R1 050.00	R 525.00	-	-	-
Other Boardrooms	R 735.00	R 315.00	-	-	-
Deposit for	R 420.00	R 210.00	-	-	-
Boardrooms –					
refundable					



GENERAL RATES

General Rates and Refuse Tariffs 2022/2023

FAIRVIEW HALL HIRE

All tariffs will be charged per session (4 hours and 30 minutes)

Session 1 Between 9h00 and 13h30

Session 2 Between 14h00 and 18h30

Session 3 Between 19h30 and 24h00

Library Boardroom (charity/welfare)	R 1 050.00 per day
Promotion of cultures and education	R 630.00
Political meetings or similar nature	R 1 470.00
Weddings and parties	R 1 575.00
Religious services, charitable institutes, or funerals	R 315.00
Use of commercial undertaking	R 1 680.00

TENDER DOCUMENTS:

TENDER VALUE	TARIFF
From R 30 000- R 200 000	R 160.44
From R 200 000- R 500 000	R 468.00
From R 500 000- R 5 million	R 805.00
From R 5 million- upwards	R1 608.08





PROPERTY RATES BY-LAWS 2022/2023



2022/2023

CONTENTS	PAGE NO.
Preamble	2
Definitions	3
Objects	6
Adoption and implementation of Rates Policy	7
Contents of Rates Policy	7
Enforcement of Rates Policy	8
General Valuation	9
Public Notice Of Valuation Rolls	9
Name and Commencement date	10



2022/2023

To provide for the levying and recovery of rates on ratable property within the Municipality's area of jurisdiction. UBuhlebezwe Municipality, hereby, in terms of section 6 of the Local Government: Municipal Property Rates Act, 2004, has by a way of a resolution adopted the Municipality's Property Rates By-law set out hereunder.

PREAMBLE

WHEREAS section 229(1) of the constitution requires a municipality to impose on property rates and surcharge on fees for the services provided by or on behalf of the municipality;

WHEREARS section 13 of the Municipal Systems Act read with section 162 of the Constitution require a municipality to promulgate municipal by-laws by publishing them in the gazette of the relevant province;

WHEREAS income derived from property rates is a critical source of revenue for municipalities to achieve their constitutional objectives, especially in arrears that have been neglected in the past due to racially discriminatory laws;

WHEREARS section 6 of the Local Government: Municipal Property Rates Act, 2004 requires a municipality to adopt by-laws to give effect to implementation of its property Rates policy; the by-laws may differentiate between different categories of properties and different categories of owners of properties liable for the payment of rates;

WHEREAS the Local Government: Municipal Property Rates Act, 2004 (Act No. 6 of 2004) came into effect on 2 July 2005.

NOW THEREFORE BE IT ENACTED by the Council of UBuhlebezwe Local Municipality, as follows:



2022/2023

1. DEFINITIONS

In these by-laws, any word or expression to which a meaning has been assigned in the Local Government; Municipal Property Rates Act, 2004, bears that meaning, and unless the context indicates otherwise –

"Agriculture" in relation to the use of a property, excludes the use of a property for the purpose of eco-tourism or for the trading in or hunting of game;

"business" in relation to property, means the use of property for the activity of buying, selling or trading in commodities or services on a property and includes any office or other accommodation on the same property and includes incidental to such activity, but does not include the business of agriculture, farming or any other business consisting of the cultivation of soils, the gathering in of crops, the rearing of livestock or the propagation and harvesting of fish or other aquatic organisms.

"Collection charges" means the charges which the Municipality is entitled to recover in terms of section 75A (1) of the Systems Act, and includes the administrative cost –

- a) Of reminding any ratepayers or customer of arrears
- b) And Of any notice rendered, sent, delivered or published to a ratepayer or customer in terms of this By-law or any other law.

"Municipality" means UBuhlebezwe municipality

"Category" means the category in relation to properties for the purpose of levying different rates, and category in relation to owners of properties for the purpose of granting exemptions, rebates and reductions.

"Constitution" means the Constitution of the Republic of South Africa, 1996 (Act No. 108 of 1996) as amended:

"Credit Control and Debt Collection By-laws" means the Municipality's promulgated Credit Control and Debt Collection By-laws, as amended from time to time.

3



2022/2023

"government property" means property owned and exclusively used by an organ of the state, excluding farm properties used for residential or agricultural purpose or not in use;

"non-permitted use" in relation to property, means any use of a property that is inconsistent with or in contravention with the permitted use of that property in which event and without condoning the no-permitted use of thereof, the property shall be valued as if it were used for such non-permitted purposes only;

"Improvement" means any building or structure on or under property, but excludes -

- (a) a structure constructed solely for the purpose of rendering the property suitable the erection of any immovable structure thereon; and
- (b) any building, structure or equipment or machinery referred to in a section 46(3) of the Local Government: Municipal Property Rates Act;

"Indigent" means any household that is legally a resident in the country and reside in UBuhlebezwe jurisdiction area, who due to a number of economic and social factors are unable to pay municipal basic services, and is registered by the municipality as such;

"Industrial" in relation to property, means the use of property for a branch of trade or manufacturing, production, assembling or processing of finished or partially finished products from raw materials or fabricated parts on such large scale that capital and labour are significantly involved, including any office or other accommodation on the property, the use of which is incidental to the use of factory.

"Municipal property" means any property retable or non-ratable, owned by the municipality;

Municipal Property Rates Act" means the Local Government: Municipal Property Rates Act, 2004 (Act No. 6 of 2004);

"Municipality" means UBuhlebezwe municipality established by in terms of section 2 of the Municipal Systems Act;

"Municipal Finance Management Act" means the Local Government: Municipal Finance Management Act, 2003 (Act No 56 of 2003) as amended;

4



PROPERTY RATES BY-LAWS

2022/2023

"Municipal Structures Act" means the Local Government: Municipal Structures Act, 1998 (Act No. 117 of 1998), as amended;

"Municipal Valuer" means the person designated as municipal valuer by the Municipality in terms of section 33 of the Municipal Property Rates Act;

"Owner" in relation to property means the owner as defined in section 1 of the Municipal Property Rates Act;

"Pensioner" for the purposes of this rates policy and eligibility for old age rebate; pensioner means any owner of a ratable property who has reached the age of 60 years or more during the financial year;

Permitted use", in relation to a property, means the limited purposes for which the property may be used in terms of—

(a) Any restrictions imposed by

(I) a condition of title;

(ii) A provision of a town planning or land use scheme; or

(b) Any legislation applicable to any specific property or properties; or

(c) Any alleviation of any such restrictions;

"Property" means-

(a) Immovable property registered in the name of a person, including, in the case of a sectional title scheme, a sectional title unit registered in the name of a person;

(b) A right registered against immovable property in the name of a person, excluding a mortgage bond registered against the property;

(c) A land tenure right registered in the name of a person or granted to a person in terms of legislation; or

(d) Public service infrastructure;



PROPERTY RATES BY-LAWS

2022/2023

"Rates Randage" means an amount in the rand levied by the Municipality on ratable property within a specified category.

"Rates Policy" means the policy on levying rates on ratable properties of UBuhlebezwe Municipality, contempted in chapter 2 of the Municipal Property Rates Act.

"Residential property" means a property included in a valuation roll in terms of section 48 (2)(b) as residential.

"Supplementary valuation roll" means a valuation roll referred to in section 78 of the Municipal Property Rates Act;

"Vacant land" in relation to property, means

- (a) land on which no immovable improvements have been erected; or
- (b) land, where the value added by immovable improvements is less than 10% of the value of the land with no immovable improvement on it applicable to urban and non-urban land;

"Valuation roll" means the valuation roll as referred to in section 30 of the Municipal Property Rates Act.

2. OBJECTS

To provide for by- laws to give effect to the rates policy of the municipality in terms of section 6(1) of the Local Government: Municipal Property Rates Act, (Act No. 6 of 2004), and to provide for any matters incidental thereto.

6



PROPERTY RATES BY-LAWS

2022/2023

3. ADOPTION AND IMPLEMENTATION OF RATES POLICY

3.1. UBuhlebezwe Municipality shall adopt and implement the Rates Policy consistent with its Municipal Property Rates Act on the levying of rates on ratable property within its jurisdiction; and

3.2. UBuhlebezwe Municipality shall not be entitled to levy rates other than in terms of the Rates Policy.

4. CONTENTS OF RATES POLICY

The Rates Policy shall, inter alia:

4.1. Apply to all rates levied by the municipality pursuant to the adoption of the Annual Budget;

4.2.1. The municipality must in terms of section 3(3) of the Act, determine or provide criteria for the for the determination of categories of properties for the purpose of levying different rates and categories of owners of properties, or categories of properties, for the purpose of granting exemptions, rebates and reductions;

4.2.2. The municipality must consult the community in terms section 4 of the Act.

4.3. Municipal council must annually review, and if necessary, amend its rates policy, and any amendments to a rates policy must accompany the municipality's annual budget when it is tabled in council in terms of section 16(2) of the Municipal Finance Management Act.

4.4. The municipality will enforce mechanisms that are consistent with the Municipal Property Rates Act and the Local Government: Municipal Systems Act, 2000 (Act No. 32 of 2000).

4.5. Categories of ratable property for the purposes of levying differential rates are in terms of section 8(2) of the Municipal Property Rates Act, determined as follows:

- (a) Residential properties
- (b) Business and Commercial properties
- (c) Industrial properties

7



PROPERTY RATES BY-LAWS

2022/2023

- (d) Municipal property (ratable)
- (e) Municipal property (not ratable)
- (f) State-owned properties
- (g) Public Service Infrastructure
- (h) Agricultural
- (i) Agricultural vacant land
- (j) Non-permitted use
- (k) Vacant land
- (I) State Trust land

5. ENFORCEMENT OF THE RATES POLICY

5.1 The levying of rates on property will be effected in terms of the Municipality's Rates Policy from time to time.

5.2 The Municipality will, as part of each annual operating budget process, determine a rate in the rand to be levied on the market value of the property in every category of properties.

5.3 A municipality may in terms of the criteria set out in its rate policy exempt a specific category of owners properties, or the owners of a specific category of properties, from payment of a rate levied on their property or grant a specific category of owners of properties, a rebate on or a reduction in the rates payable in respect of their properties.

5.4 Rates will be recovered monthly and annually.

5.5 Recovery of rates due will be in accordance with the municipality's Credit Control Policy.



PROPERTY RATES BY-LAWS

2022/2023

6. GENERAL VALUATION

6.1 The municipality will undertake a general valuation of all ratable properties in its area of jurisdiction.

6.2 The municipality will undertake supplementary valuations on an ongoing basis and prepare a supplementary valuation roll once during each financial year.

6.3 The municipality will in accordance with section 79 of the Municipal Property Rates Act, make amendments regularly to the particulars on the valuation roll.

7. PUBLIC NOTICE OF VALUATION ROLLS

(1) The valuer of a municipality must submit the certified valuation roll to the municipal manager, and the municipal manager must within 21 days of receipt of the roll—

(a) publish in the prescribed form in the *Provincial Gazette*, and once a week for two consecutive weeks advertise in the media, a notice—

(i) stating that the roll is open for public inspection for a period stated in the notice, which may not be less than 30 days from the date of publication of the last notice; and

(ii) Inviting every person who wishes to lodge an objection in respect of any matter in, or omitted from, the roll to do so in the prescribed manner within the stated period;

- (b) disseminate the substance of the notice referred to in paragraph (a) to the local community in terms of Chapter 4 of the Municipal Systems Act; and
- (c) Serve, by ordinary mail or, if appropriate, in accordance with section 115 of the Municipal Systems Act, on every owner of property listed in the valuation roll a copy of the notice referred to in paragraph (a) together with an extract of the valuation roll pertaining to that owner's property.

(2) If the municipality has an official website or another website available to it, the notice and the valuation roll must also be published on that website.



PROPERTY RATES BY-LAWS

2022/2023

8. NAME AND COMMENCEMENT DATE

8.1 These by-laws will be known as UBuhlebezwe: Property Rates By-laws

8.2 These by-laws will come into effect on 1 July 2022.

PROVINCIAL NOTICE 250 OF 2022

DEPARTMENT OF TRANSPORT

NATIONAL ROAD TRAFFIC ACT, 1996 (ACT NO. 93 OF 1996): APPOINTMENT OF A NEW REGISTERING AUTHORITY

The Member of KwaZulu-Natal Executive Council for Transport has, in terms of section 3(1) of the National Road Traffic Act, 1996 (Act No. 93 of 1996), declared the following Municipality as a KwaZulu-Natal Registering Authority with effect from the date of publication of this notice.

Nongoma Municipality Lot No. 103 Main Street Nongoma 3950

PROVINSIALE KENNISGEWING 250 VAN 2022

DEPARTEMENT VAN VERVOER

NASIONALE PADVERKEERSWET, 1996 (WET NO. 93 VAN 1996): AANSTELLING VAN NUWE REGISTRASIE-OWERHEID

Die Lid van die KwaZulu-Natal Uitvoerende Raad verantwoordelik vir Vervoer het, ingevolge artikel 3(1) van die Nasional Padverkeerswet, 1996 (Wet No. 93 van 1996), die volgende kantoor as 'n KwaZulu-Natal Registrasie Owerheid verklaar, met ingang van die datum van publikasie van heirdie kennisgewing.

> Nongoma Municipality Lot no 103 Main Street Nongoma 3950

UMNYANGO WEZOKUTHUTHA

UMTHETHO WOKUHAMBA KWEZIMOTO EMGWAQENI KAZWELONKE,1996 (UMTHETHO NO. 93 KA 1996) UKUQOKWA KWESIKHUNGO ESISHA SOKUBHALISA IZIMOTO

UNgqongqoshe wezokuThutha waKwaZulu-Natali, ngokwesigaba 3(1) soMthetho wokuHamba KweziMoto eMgwaqeni kaZwelonke, 1996 (uMthetho No. 93 ka 1996), umemezela uMasipala olandelalyo njengesiKhungo sokuBhalisa iziMoto KwaZulu-Natal kusukela ngosuku okuyoshicilelwa ngalo lesi saziso.

Nongoma Municipality Lot No. 103 Main Street Nongoma 3950

This gazette is also available free online at www.gpwonline.co.za

Printed by and obtainable from the Government Printer, Bosman Street, Private Bag X85, Pretoria, 0001. Contact Centre Tel: 012-748 6200. eMail: info.egazette@gpw.gov.za Publications: Tel: (012) 748 6053, 748 6061, 748 6065