

Vol: 16

KwaZulu-Natal Province KwaZulu-Natal Province Isifundazwe saKwaZulu-Natali

Provincial Gazette • Provinsiale Koerant • Igazethi Yesifundazwe

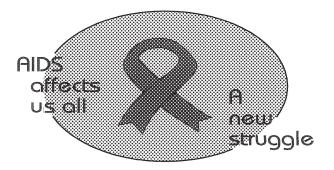
(Registered at the post office as a newspaper) • (As 'n nuusblad by die poskantoor geregistreer) (Irejistiwee njengephephandaba eposihhovisi)

PIETERMARITZBURG

30 JUNE 2022 30 JUNIE 2022

Part 1 of 3

We all have the power to prevent AIDS



Prevention is the cure

AIDS HELPUNE

No: 2424

0800 012 322

DEPARTMENT OF HEALTH

N.B. The Government Printing Works will not be held responsible for the quality of "Hard Copies" or "Electronic Files" submitted for publication purposes





IMPORTANT NOTICE:

THE GOVERNMENT PRINTING WORKS WILL NOT BE HELD RESPONSIBLE FOR ANY ERRORS THAT MIGHT OCCUR DUE TO THE SUBMISSION OF INCOMPLETE / INCORRECT / ILLEGIBLE COPY.

No future queries will be handled in connection with the above.

Contents

	G_0	azette	Pag
No.		No.	No.
	MUNICIPAL NOTICES • MUNISIPALE KENNISGEWINGS		
173	Local Government: Municipal Systems Act (32/2000): Umdoni Municipality Credit Control and Debt Collection By Laws and Policy	n 2424	3
174	Municipal Property Rates Act (6/2004): Public notice to all property owners calling for inspection of New Supplementary Roll 5	2424	4
175	Local Government: Municipal Property Rates Act (6/2004): Richmond Local Municipality: Municipal Property		
176	Rates By-Law 2022/2023Local Government: Municipal Finance Management Act (56/2003): Mpofana Municipality: Approval of Final	2424	5
	Tariffs & Municipal Property Rates Policy	2424	8
177	Local Government: Municipal Property Rates Act (6/2004): Endumeni Local Municipality: Assessment of General Rates for 2022/2023	2424	11
177	Wet op Plaaslike Regering: Munisipale Eiendomsbelasting (6/2004): Endumeni Plaaslike Munisipaliteit:	0.40.4	40
178	Vasstelling van Algemene Belastings vir 2022/2023Local Government: Municipal Property Rates Act (6/2004): Endumeni Local Municipality: Public notice calling		12
470	for inspection of Supplementary Valuation Roll No. 17 and lodging of objections	,	14
178	Plaaslike Owerheids: Munisipale Eiendomsbelastingswet (6/2004): Endumeni Plaaslike Munisipaliteit: Openbare Kennisgewing met beroep op Inspeksie van Aanvullende Waardasielys No. 17 en indiening van		
470	besware	2424	15
179	Spatial Planning and Land Use Management Act (16/2013): uMhlathuze Local Municipality: Adoption of the Fifth Generation Spatial Development Framework (SDF), 2022/2023 – 2026/2027	2424	17
	PROVINCIAL NOTICES • PROVINSIALE KENNISGEWINGS		
261	Local Government: Municipal Property Rates Act (6/2004): Greater Kokstad Municipality: Resolution Levying		
262	Property Rates for the Financial Year 1 July 2022 to 30 June 2023		18
202	Road Carrier Permits: KwaZulu-Natal	2424	20

MUNICIPAL NOTICES • MUNISIPALE KENNISGEWINGS

MUNICIPAL NOTICE 173 OF 2022



UMDONI MUNICIPALITY

THE J. E. W. E. L OF THE SOUTH COAST

PUBLIC NOTICE

MUNICIPAL NOTICE NO: 49 / 2022

UMDONI MUNICIPALITY CREDIT CONTROL AND DEBT COLLECTION BY LAWS AND POLICY

NOTICE IS HEREBY GIVEN THAT IN TERMS OF SECTION 96(b) and section 98(1) of the Local Government: Municipal Systems Act No. 32, 2000 that the Umdoni Municipality Credit Control and Debt Collection By-Laws and Policy is being gazetted in accordance with legislation. COUNCIL, ON 25 MAY 2022, HAS ADOPTED THE MUNICIPAL CREDIT CONTROL AND DEBT COLLECTION POLICY AND BY-LAWS (EFFECTIVE 1 JULY 2022 TO 30 JUNE 2023).

MRS TC NDLELA MUNICIPAL MANAGER Umdoni Municipality P O Box 19 Scottburgh 4180

MUNICIPAL NOTICE 174 OF 2022



UMDONI MUNICIPALITY "THE J.E.W.E.L OF THE SOUTH COAST"

MUNICIPAL NOTICE NO: 52/2022

PUBLIC NOTICE TO ALL PROPERTY OWNERS CALLING FOR INSPECTION OF NEW SUPPLEMENTARY ROLL 5

A notice is to be served to each owner under the requirements of Section 49 (1) (c) and Section 78(2) of the Municipal Property Rates Act, 2004 (Act No. 6 of 2004). The purpose of the notice is to advise you of the valuation placed on your property as determined during the Supplementary Roll No 7. Municipal Notice 52/2022 is the official notice advising you of your rights to view the supplementary roll No 5 and the process to follow to submit an objection.

All those Property Owners who have **not** supplied us with their postal address or notified us of their change of address are advised that should they not submit their objections by the closing date of **29 July 2022**, Council will not be held liable.

The Supplementary Roll No 7 will be open for inspection from **20 June 2022.** The valuation Roll can be inspected at the Scottburgh Municipal Offices and will also be available on the Umdoni Municipality website www.umdoni.gov.za and libraries.

Should you require assistance with the completion and submission of objection forms please contact the Rates Department, should you wish to complete and submit your objection form without assistance the objection forms are available on the website www.umdoni.gov.za.

The Municipality will furnish each person liable for the payment of rates with a written account in terms of Section 27(1) of the Act. In terms of section 27(2) a person is liable for payment of rates whether or not that person has received a written account in terms of 27(1). If a person has not received a written account, that person must make the necessary enquiries from the municipality.

For enquiries please contact the Rates Section on 039 976 1202.

Mrs TC NDLELA MUNICIPAL MANAGER

MUNICIPAL NOTICE 175 OF 2022



RICHMOND LOCAL MUNICIPALITY

MUNICIPAL PROPERTY RATES BY-LAW 2022/2023

Notice No. 6.1-31/05/2022

Richmond municipality, hereby, in terms of section 6 of the Local Government: Municipal Property Rates Act, 2004, has by way of No 6.1-31/05/2022 adopted the Municipality's Property Rates By-law set out hereunder.

RICHMOND MUNICIPALITY MUNICIPAL PROPERTY RATES BY-LAW

PREAMBLE

WHEREAS section 229(1) of the Constitution requires a municipality to impose rates on property and surcharges on fees for the services provided by or on behalf of the municipality.

AND WHEREAS section 13 of the Municipal Systems Act read with section 162 of the Constitution require a municipality to promulgate municipal by-laws by publishing them in the gazette of the relevant province.

AND WHEREAS section 6 of the Local Government: Municipal Property Rates Act, 2004 requires a municipality to adopt by-laws to give effect to the implementation of its property rates policy; the by-laws may differentiate between the different categories of properties and different categories of owners of properties liable for the payment of rates;

NOW THEREFORE BE IT ENACTED by the Council of the Richmond Municipality, as follows:

1. DEFINITIONS

In this by-law, any word or expression to which a meaning has been assigned in the Local Government: Municipal Property Rates Act, 2004 (Act No. 6 of 2004), shall bear the same meaning unless the context indicates otherwise.

'Municipality' means (name of the municipality);

'Property Rates Act' means the Local Government: Municipal Property Rates Act, 2004 (Act No 6 of 2004);

'Rates Policy' means the policy on the levying of rates on rateable properties of the (name of municipality), contemplated in chapter 2 of the Municipal Property Rates Act.

2. OBJECTS

The object of this by-law is to give effect to the implementation of the Rates Policy as contemplated in section 6 of the Municipal Property Rates Act.

3. ADOPTION AND IMPLEMENTATION OF RATES POLICY

- 3.1. The Municipality shall adopt and implement its Rates Policy consistent with the Municipal Property Rates Act on the levying of rates on rateable property within the jurisdiction of the municipality; and
- **3.2.** The Municipality shall not be entitled to levy rates other than in terms of its Rates Policy.

4. CONTENTS OF A RATE POLICY

The Rates Policy shall, inter alia:

- 4.1. Apply to all rates levied by the Municipality pursuant to the adoption of its Annual Budget;
- 4.2. Comply with the requirements for:
 - 4.2.1. the adoption and contents of a rates policy specified in section 3 of the Act;
 - 4.2.2. the process of community participation specified in section4 of the Act; and
 - 4.2.3. the annual review of a Rates Policy specified in section 5 of the Act.
- 4.3. Provide for principles, criteria and implementation measures that are consistent with the Municipal Property Rates Act for the levying of rates which the Council may adopt; and
- 4.4. Provide for enforcement mechanisms that are consistent with the Municipal Property Rates Act and the Local Government: Municipal Systems Act, 2000 (Act No. 32 of 2000).

5. ENFORCEMENT OF THE RATES POLICY

The Municipality's Rates Policy shall be enforced through the Credit Control and Debt Collection Policy and any further enforcement mechanisms stipulated in the Act and the Municipality's Rates Policy.

6. SHORT TITLE AND COMMENCEMENT

This By-law is called the Municipal Property Rates By-law, and takes effect on 1 July 2022.

MUNICIPAL NOTICE 176 OF 2022



OFFICE OF THE MUNICIPAL MANAGER

MPOFANA MUNICIPALITY-UMASIPALA WASE MPOFANA 10 CLAUGHTON TERRACE, MOOI RIVER 3300

Enquiries : Ms K. Buthelezi	Tel : 033-2631221	Post Box : P.O. Box 47
Imibuzo :	Ucingo :	Isikhwamasepos : Mooi River
Navrae :	Telefoon :	PrivaatSak : 3300
Reference : Notice 002	Fax : 033-2631127	Date : 09 May 2022
Reference : Notice 002 Inkomba :	Fax : 033-2631127 iFeksi :	Date : 09 May 2022 Datum :

PUBLIC NOTICE

APPROVAL OF FINAL TARIFFS & MUNICIPAL PROPERTY RATES POLICY

Notice is hereby given in terms of the Local Government Municipal Finance Management Act (56 of 2003) read together with Chapter 4 and Section 75A of the Local Government: Municipal Systems Act 32 of 2000 and the Municipal Property Rates Act (No 6 of 2004) the final Tariffs and Municipal Property Rates Policy of the Mpofana Municipality has been approved by the council Resolution taken on the 30th May 2022 in terms of Section 24(1) of the Local Government Municipal Finance Management Act No 56 of 2003,and the Mpofana Municipality hereby makes public its final 2022/2023 Tariffs and Municipal Property Rates Policy is open for public inspection at the Mpofana Municipal Offices, 10 Claughton Terrace, Mooi River and on the website www.mpofana.gov.za.

Should you have any queries, please do not hesitate to contact the Rates Department on (033) 263 1221.

DR E.H. Dladla Municipal Manager Mpofana Local Municipality Mpofana Municipality has determined the rates payable on all rate payable properties within the area of Mpofana Municipality for the financial year 01 July 2022 to 30 June 2023 as listed below on the market value of the property as stated in the valuation roll.

	Tariff2021 / 2022	Tariff2022 / 2023		
RATESCATEGORY	Current	Approved Tariffs	Rebate	Other Rebate
AGRICUTURAL PROPERTY	0.001489	0.001227324	0%	
BUSINESS& COMMERCIAL	0.010153	0.007445566	0%	
INDUSTRIAL	0.013538	0.014187824	0%	
MUNICIPAL	0.0000000	0.0000000	100%	
PLACE OFWORSHIP	0.0000000	0.0000000	100%	
PROTECTED AREA	0.0000000	0.0000000	100%	
PUBLIC BENEFIT ORGANISATION	0.001489	0.001560472	0%	
PUBLIC SERVICEINFRASTRUCTURE	0.001489	0.001560472	100%	
RESIDENTIAL	0.007446	0.007803408	35%	90,000.00
PUBLIC SERVICE PURPOSE1	0.014892	0.015606816	0%	
VACANT LAND	0.007446	0.007803408	0%	

All other exemptions are disclosed in the Rates Policy and may in certain instances be applied to the rates assessed above.

GENERAL:

- Rates will be payable monthly in twelve (12) equal installments with the first installment payable on the 1st July 2022 and the last installment payable on the 30 th June 2023 _{st}
- 2. The date on which the determination of rates comes into operationis1 st July 2022
- 3. Any arrear rates will be subject to legal action as per the Municipality's Debt Collection & Credit Control Policy.
- 4. Any rates that are not paid on the due date will be subject to interest at the rate of 1.5%per month or part thereof
- 5. Residential Pensioners will apply for rates rebate of 35%

AMENDMENTS TO TARIFFS 2021/2022 FINANCIALYEAR

Notice is hereby given in terms of Section75A (3) (b) of the Local Government Municipality Systems Act (Act 32 of 2000), that the Mpofana Municipal Council plans to amend its tariffs in respect to the following:

	Tariff 2022/ 2023
ELECTRICITY CATEGORY	Approved
DOMESTIC CREDIT & PREPAID METERTARIFF	
INCLINING BLOCKTARIFF	
0- 50 kWh	1.3523
51- 350 kWh	1.7387
351- 600 kWh	2.4472
601>kWh	2.8819
COMMERCIAL CREDIT METERTARIFF	2.7505
Monthly Charge	2.7585 196.0839
COMMERCIAL PREPAID METERTARIFF	
	2.8982
Monthly Charge	0.0000
INDUSTRIAL	
NOTIFIED DEMAND	89.8794
ACTUAL DEMAND	44.0698
Monthly Charge	14696.1796
SUMMER	
Peak	2.4353
Standard	1.7317
Off Peak	1.1641
WINTER	
Peak	6.8408
Standard	2.2796
Off Peak	1.3031
INDUSTRIALHIGH	
SUMMER	
Peak	4.0470
Standard	1.6472 1.1715
Off Peak	
Network Access Charge	0.7877
Network Demand Charge	39.5046 49.5508
Service Charge	13273.9240
WINTER	13273.9240
Peak	4.6559
Standard	1.5211
Off Peak	0.8814
Network Access Charge	47.4055
Network Demand Charge	55.3064
Service Charge	13431.9945
Oct vice Origing	13431.9945

Prepaid customers are advised of the following: The prepaid minimum purchase has been set at R20. Customers who make use of the3rdParty Vendors will pay a 5% commission which is a convenience fee and will be added unto the tariff. Customers who do not wish to pay the additional charges are encouraged to make use of the municipal cashier offices which is open during office hours which are from 08:00 to 15:00 Monday to Friday & 08:00 to 11: 00am Saturday

MUNICIPAL NOTICE 177 OF 2022

ENDUMENI LOCAL MUNICIPALITY

ASSESSMENT OF GENERAL RATES FOR 2022/2023

Notice is hereby given in terms of Section 14 of the Local Government Municipal Property Rates Act No. 6 of 2004, that by resolution C01/31/05/22 taken on 31 May 2022 the Council of Endumeni Municipality has resolved to determine the rates payable on all rateable property within the area of Endumeni Local Municipality for the financial year 1 July 2022 to 30 June 2023 as the following cents in the rand on the market value of the property as stated in the valuation roll:

CATEGORY DESCRIPTION	RANDAGE
Agriculture properties	0.4900c/R
Business and Commercial properties	5.1100c/R
Cemetery (Private)	-
Industrial properties	5.1200c/R
Mining Properties	5.1100c/R
Municipal Properties	-
Public Benefits Organizations	-
Public Service Infrastructure	0.4900c/R
Public Service Properties	5.8100c/R
Residential Properties	1.9500c/R
Vacant properties	11.6900c/R
Public Worship	-

- 1. All rebates, reduction and exemptions be approved as stipulated in the 2022/23 rate policy as adopted by council.
- 2. The above rebates are conditional and will be forfeited if the rates are not paid within sixty (60) days of the date of issue of account.
- 3. Any property rates that are not paid on the due date will be subjected to interest at the rate of 1% per month or part thereof.
- 4. A collection fee of 10% will be raised on amount outstanding for longer than 120 days
- 5. Any rates remaining unpaid longer than five (5) months will be subject to legal actions to recover the arrear amount in accordance with the council credit control policy and debt collection policy by laws.
- 6. In accordance with section 26(1)(a) of the municipal property rates Act no 6 of 2004, the property rates accruing as in accordance with the above shall be payable in twelve (12) monthly instalments within 30 days of the date of issue of account, unless arranged otherwise with council.
- 7. Council approve a 10% discount on all rates accounts for 2022/2023 financial year paid in full by the end of business on 15 August 2022, subject thereto that rates, penalties, and interest on rate for prior years are also paid in full.
- 8. The aforementioned 10% discount shall in terms of section 26(1)(b) of the Municipality property rates Act No 6 of 2004, only be granted to owners of immovable property who had entered into written agreement with the council for payment of the full amount of rates due for the 2022/2023 financial year before 15 August 2022, provided that any owner of immovable property who does not abide by the written agreement so entered into shall forfeit all rebates, reductions and exemption granted.
- 9. This notice as well as the approved 2022/2023 Rates Policy is also available on the Endumeni Municipality's website www.endumeni.gov.za

LS HLONGWANE
ACTING MUNICIPAL MANAGER

Notice No. 59/2022

MUNISIPALE KENNISGEWING 177 VAN 2022

ENDUMENI PLAASLIKE MUNISIPALITEIT

VASSTELLING VAN ALGEMENE BELASTINGS VIR 2022/2023

Kennis geskied hiermee ingevolge Artikel 14 van die Wet op Plaaslike Regering: Munisipale Eiendomsbelasting no 6 van 2004 dat ingevolge raadsbesluit C01/31/05/22 geneem op 31 Mei 2022 die Raad van die Endumeni Plaaslike Munisipaliteit bepaal het dat belasting betaalbaar op alle belasbare eiendomme binne die Endumeni Munisipale gebied vir die finansiële jaar 1 Julie 2022 tot 30 Junie 2023 met die volgende sent in die rand op die markwaarde van die eiendom soos in die Waardasierol vermeld, vasgestel word:

BESKRYWING VAN KATEGORIE	SENT PER RAND OP MARKWAARDE
Landboueiendomme	0.4900c/R
Besigheids en Kommersiële Eiendomme	5.1100c/R
Begraafplaas (Privaat)	-
Nywerheidseiendomme	5.1200c/R
Mynbou eiendomme	5.1100c/R
Munisipale eiendomme	-
Organisasies van Openbare Belang	-
Openbare Diens Infrastruktuur	0.4900c/R
Openbare Diensdoeleindes	5.8100c/R
Residensiële Eiendomme	1.9500c/R
Vakante Eiendomme	11.6900c/R
Openbare Godsdiensdoeleindes	-

- 1. Alle karting vermenderings en vrystellings word goedgekeur soos in die Raad se aanvaarde Belastingsbelied vir 2022/2023 vervat.
- Die karting is voorwaardelik en sal verbeur word indien belastings nie binne sestig (60) dae vanaf uitreiking van die rekening betaal word nie
- 3. Enige eiendomsbelasting wat nie op die vasgestelde datum is nie sal onderhewig wees aan 'n rentekoers van 1% per maand of gedeelte daarvan.
- 4. 'n Invorderingsfooi van 10% sal gehef word op bedrae uitstaande vir langer as 120 dae.
- Enige belasting uitstaande vir as vrf (5) maande sal onderhewig wees aan regsakie om die agterstallige bedrag te verhaal ingevolge die Raad se Kredietbeheer en Skuldinvorderingsverordeninge.
- 6. Ingevolge Artikel 26(1)(a) van die Wet op Plaaslike Regering: Munisipale Eiendomsbelasting nr 6 van 2004 is die eiendomsbelasting wat voortspruit uit die tariewe soos hierbo vermeld, betaalbaar in twaalf (12) maandelikse paaiemente binne 30 dae vanaf datum van rekening, tensy andersins met die Raad ooreengekom.
- 7. Die voormelde 10% korting sal, ingevolge Artikel 26(1)(b) van die Wet op Plaaslike Regering: Munisipale Eiendomsbelasting nr 6 van 2004, slegs toegestaan word aan eienaars van onroerende eiendom wie 'n skriftelike ooreenkoms met die Munisipaliteit aangaan om die volle belasting verskuldig vir die 2022/2023 finansiële jaar voor of op 15 Augustus 2022 te betaal, onderhewig daaraan dat enige eienaar van onroerende eiendom wie nie sodanige geskrewe oorenkoms gestand doen nie alle kortings, afslag en vrystellings toegestaan, sal verbeur.
- 8. Hierdie kennisgewing, asook die goedgekeurde 2022/2023 Belastingsbeleid is beskikbaar op die Munisipaliteit Endumeni se webwerf www.endumeni.gov.za

LS HLONGWANE
WAARNENENDE MUNISIPALE BESTUURDER

Kennisgewing nr.58/2022

UMASIPALA WASENDUMENI

UKUHLOLWA KWAMA-RATES KA 2022/2023

Niyaziswa ukuthi ngokweSigaba 14 Somthetho Womtelo Wezindawo ZikaMasipala No. 6 ka 2004, ngokwe sinqumo C01/31/05/22 esathathwa ngo 31 Nhlaba 2022 Umkhandlu ka Masipala waseNdumeni usunqume ukuthi imali ezokhokhwa ngama intela ku Masipala waseNdumeni kunyaka wezimali 1 Ntulikazi 2022 kuya ku 30 Nhlangulana 2023 yilamasenti erandini ngokubiza kwendawo ngokomqulu wokuhlolwa kwayo:

UKUCHAZWA KWENDAWA	ERANDI
Izindawo zolimo ezilinywayo	0.4900c/R
Izindawo zamabhizinisi	5.1100c/R
Amangcwaba (Abazimele)	-
Izindawo Zamafemu	5.1200c/R
Izindawo Zezimayini	5.1100c/R
Izindawo Zikamasipala	-
Izindawo Zokusiza Umphakathi	-
Izindawo Zezingqalasizinda Zomphakathi	0.4900c/R
Izindawo zezinhlangano zomphakathi	5.8100c/R
Izindawo zokuhlala	1.9500c/R
Izindawo Ezingenamuntu	11.6900c/R
Izindawo Zokukhonza Zomphakakathi	-

- Izaphulelo ,izinciphiso noshwele kolandela imigomo yentela ka 2022/2023 njengokuphasiswa uMkhandlu.
- Izaphulelo ezingenhla zinemigomo futhi uyozilahlekelwa uma intela engakakhokwa kungakapheli zinsuku ezingama shumi ayisithupha (60) kuohume i-akhawunti
- Noma yimaphi amanani entela engakhokhiwe ngosuku olufanele azokhokhiswa inzalo yenani elingu-1% ngenyanga noma ingxenye yalokho.
- Imali yezinga lokuqoqa lika 10% lizokhokhiswa kwabakweleta ngaphezu kwezinsuku eziyi -120
- 5. Uma ungakhokhi kuze kuphele izinyanga ezinhlanu(5) uyothathelwa izinyathelo zomthetho ngokwenqubomgomo yoMkhandlu yokuqoqa kwezikweletu.
- 6. ngokuhambisana nesigaba sama-26(1)(a) somthetho womthelo wezindawo ZikaMasipala Nombolo 6 wezi 2004, intela yezindawo ngokwalomthetho kufanele ikhokhwe ngezitolomende eziyi-12 ngenyanga kungakapheli izinsuku ezingama-30 kuphume i-akhawunti noma uze kwaMasipala uzohlela ngokunye.
- 7. UMkhandlu uvumela isaphulelo sika 10% kuwo wonke amanani entela wonyakawezimali wezi-2022/2023 akhokhelwe ngokuphelele kungakapheli usuku ngomhlaka 15 KuNcwaba 2022 uma nentela yonyaka ondlule ikhokhwelwe ngokuqcwele.
- 8. Lesisaphulelo esingu 10% esesishiwo, NgokweSigaba 26(1)(b) Somthetho Womtelo Wezindawo ZikaMasipala nombolo 6 wezi-2004, siyonikezwa kuphela kulabo banikazi bezindawo abanesivumelwano noMkhandlu esibhalwe phansi sokukhokha ngokugcwele intela yonyaka wezimali wezi-2022/2023 ngaphambi noma ngomhlaka 15 UNcwaba 2022, niyaqwashiswa ukuthi noma umuphi umnikazi wendawo ophula isivumelwano esibhaliwe ayesenzile, uyohluthwa zonke izaphulelo, izinciphiso kanye noshwele abenikezwe bona.
- Lesisaziso Kanye ne nqubomgomo yemail yentela yonyaka wezimali 2022/2023 iyatholakala kuwebhusayithe kaMasipala: www.endumeni.gov.za

LS HLONGWANE IBAMBA LEMENENJA KAMASIPALA Esaziso Esingunombolo .60/2022

MUNICIPAL NOTICE 178 OF 2022

ENDUMENI LOCAL MUNICIPALITY

PUBLIC NOTICE CALLING FOR INSPECTION OF SUPPLEMENTARY VALUATION ROLL No.17 AND LODGING OF OBJECTIONS

Notice is hereby given in terms of Section 49(1)(a)(i) of the Local Government: Municipal Property Rates Act, 2004 (Act No. 6 of 2004), hereinafter referred to as the "Act", that the supplementary valuation roll no. 17 for the financial year 2021/2022 is open for public inspection at the Municipal Offices, 64 Victoria Street, Dundee; the Municipal Offices, Biggar Street, Glencoe; the Municipal Offices, Market Square, Wasbank; all libraries within the area of jurisdiction of the Endumeni Local Municipality, as well as on the Municipality's website www.endumeni.gov.za, from 20 June 2022 to 22 July 2022.

An invitation is hereby made in terms of section 49(1)(a)(ii) read with Section 78(2) of the Act that any owner of property, or other person who so desires, may lodge an objection with the Municipal Manager in respect of any matter reflected in, or omitted from, the supplementary valuation roll within the above-mentioned period.

Attention is specifically drawn to the fact that, in terms of section 50 (2) of the Act, an objection must be in relation to a specific individual property and not against the supplementary valuation roll as such. The form for the lodging of an objection is obtainable at the aforementioned municipal offices. The completed forms must be returned to the following address on or before the expiry date of the period afforded for public inspection as stated above: The Acting Municipal Manager, Private Bag 2024, Dundee, 3000. For enquiries please telephone Nic Bezuidenhoudt or Mohamed Adam on telephone number 034 – 393 1121 or send an e-mail to nicb@endumeni.gov.za or mohamed@endumeni.gov.za.

L. S. HLONGWANE ACTING MUNICIPAL MANAGER **NOTICE No. 66/2022**

MUNISIPALE KENNISGEWING 178 VAN 2022

ENDUMENI PLAASLIKE MUNISIPALITEIT

OPENBARE KENNISGEWING MET BEROEP OP INSPEKSIE VAN AANVULLENDE WAARDASIELYS No. 17 EN INDIENING VAN BESWARE

Kennis geskied hiermee ingevolge Artikel 49(1)(a)(i) van die Plaaslike Owerheids: Munisipale Eiendomsbelastingswet, 2004 (Wet No. 6 van 2004), hierna verwys as die "Wet", dat die aanvullende waardasielys no. 17 ten opsigte van die 2021/2022 finansiële jaar beskikbaar is vir openbare inspeksie by die Munisipale Kantore, Victoriastraat 64, Dundee; die Munisipale Kantore, Biggarstraat, Glencoe; die Munisipale Kantore, Markplein, Wasbank, alle biblioteke binne die regsgebied van die Endumeni Plaaslike Munisipaliteit, en op die Munisipaliteit se webwerf www.endumeni.gov.za, vanaf 20 Junie 2022 tot 22 Julie 2022.

'n Beroep word hiermee, ingevolge artikel 49(1)(a)(ii) saamgelees met Artikel 78(2) van die Wet, gedoen op die eienaar van eiendom, of enige ander persoon wie daartoe wens, om binne die voormelde tydperk beswaar by die Munisipale Bestuurder aan te teken teen enige aangeleentheid wat daarin verskyn, of wat daaruit weggelaat is. U aandag word daarop gevestig dat, ingevolge artikel 50(2) van die Wet, enige beswaar gerig moet wees tot 'n spesifieke individuele eiendom en nie teen die aanvullende waardasielys as sulks nie.

Die nodige vorms vir die indien van besware sal verkrygbaar wees by die munisipale kantore soos hierbo vermeld. Voltooide vorms moet voor of op die laaste datum vir openbare inspeksie soos hierbo genoem versend word na die volgende adres: Die Waarnemende Munisipale Bestuurder, Privaatsak 2024, Dundee, 3000. Enige navrae kan gerig word aan Nic Bezuidenhoudt of Mohamed Adam by telefoonnommer 034 – 393 1121 of per e-pos aan nicb@endumeni.gov.za of mohamed@endumeni.gov.za.

L. S. HLONGWANE KENNISGEWING No. 66/2022 WAARNEMENDE MUNISIPALE BESTUURDER

UMASIPALA WASENDUMENI

ISAZISO ESIMEMA UMPHAKATHI UKUBA UZOHLOLA UHLU ISICHIBIYELO SOHLU No. 17 LWEZILINGANISOMANANI NOKUFAKA ISICELO SOKUPHIKISA

Kwaziswa umphakathi ngokwesigaba 49(1)(a)(i) soMthetho woHulumeni Basemakhaya: uMthetho Wentela yoBuninimhlaba kaMasipala we-2004, (uMthetho ongunombolo 6 we-2004), obuye ubizwe ngokuthi uMthetho, ukuthi uhlu isichibiyelo sohlu no.17 lwezilinganisomanani lonyaka wezimali ye- 2021/2022 seluvulelekile ukuthi umphakathi uluhlole emahhovisi kamasipala ku 64 Victoria Street, Dundee; Biggar Street, Glencoe; Market Square, Wasbank; nakuyoyonke imitapoyezincwadi ekuMasipala Endumeni, kusukela 20 Unhlangulana 2022 kuya 22 Untulikazi 2022, ngaphezu kwalokho noma loluhlu luyatholakala ekhelini lesizindalwazi elithi www.endumeni.gov.za.

Kumenywa, ngokwesiGaba 49(1)(a)(ii) sifundwa ngokuhlanganyela nesigaba 78(2) soMthetho, noma ngubani ongumnikazi womhlaba noma omunye nje-ke umuntu onesifiso sokuba afake isicelo sokuphikisa emenenjeni kamasipala nganoma yikuphi okusohlwini lwezilinganisomanani noma okusalile ohlwini esichibiyelweni sohlu lwezilinganisomanani phakathi kwesikhathi esibekwe ngenhla. Umphakathi uyaxwayiswa ukuthi ngokwesiGaba 50(2) soMthetho ukuphikisa kumele kuqondane ngqo nalowo mhlaba ofisa ukuphikisa ngawo kodwa kungabi ngesohlu esichibiyelweni sohlu lwezilinganisomanani.

Ifomu lokufaka isiphikiso sakho litholakala kulamakheli loMasipala abangenhla. Amafomu asegcwalisiwe kumele abuyiselwe kuleli kheli elilandelayo ngomhlaka noma ngaphambi kokuphela kwesikhathi esishiwo ngenhla ukuze umphakathi uhlole: The Acting Municipal Manager, Private Bag 2024, Dundee, 3000. Uma ufuna ukubuza sicela ushayele kule nombolo yocingo 034 – 393 1121 noma usebenzise leli kheli lombikombani (email) nicb@endumeni.gov.za noma mohamed@endumeni.gov.za.

L. S. HLONGWANE ISAZISO ESINGUNOMBOLO: 66/2022 IMENENJA KAMASIPALA EBAMBELE

MUNICIPAL NOTICE 179 OF 2022

UMHLATHUZE LOCAL MUNICIPALITY

ADOPTION OF THE FIFTH GENERATION SPATIAL DEVELOPMENT FRAMEWORK (SDF), 2022/2023 - 2026/2027

Notice is hereby given in terms of Section 20(1) of the Spatial Planning and Land Use Management Act 16 of 2013 (known as SPLUMA) that the uMhlathuze Local Municipality, at its Council meeting held on 25 May 2022, has adopted its Fifth Generation Spatial Development Framework (SDF) for 2022/2023 – 2026/2027 by way of Resolution 15424.

The SDF details spatial policies, strategies and implementation mechanisms applicable to the Municipality and it also includes those technical components as contemplated in Section 21 of SPLUMA.

The document can be viewed on/downloaded from the municipal website (www.umhlathuze.gov.za)

For any further enquiries on the above, please contact:

Contact Person: Mr Ntobeko Hlatshwayo

Email: <u>hlatshwayonn@umhlathuze.gov.za</u>

Also copy: creg@umhlathuze.gov.za

Number: 035-9075549

Mr NG ZULU ACTING MUNICIPAL MANAGER

Provincial Notices • Provinsiale Kennisgewings

PROVINCIAL NOTICE 261 OF 2022

Notice No 129-2021/2022

Date 10 JUNE 2022

GREATER KOKSTAD MUNICIPALITY



MUNICIPAL NOTICE NO:129-2021/2022

RESOLUTION LEVYING PROPERTY RATES FOR THE FINANCIAL YEAR 1 JULY 2022TO 30 JUNE 2023

Notice is hereby given in terms of section 14(1) and (2) of the Local Government: Municipal Property Rates Act, 2004; that at its meeting of 31 May 2022, the Council resolved by way of council resolution, to levy the rates on property reflected in the schedule below with effect from 1 July 2022.

Category of property	Rate Ratio	Cent amount in the Rand rate determined for the relevant property category
Residential property	1:1	0.016910
Organ of State-Residential	1:1	0.016910
Business & Commercial	1:2	0.033820
Industrial	1:2	0.033820
Agricultural	1:0.25	0.0042280
Government	1:2.5	0.042280
Public Service Infrastructure	1:0.25	0.004230
Municipal	1:1	0.016910
Vacant Land Residential	1:1	0.016910
Public benefit Organisation	1:0.25	0.004230

EXEMPTIONS, REDUCTIONS AND REBATES

"In terms of section 15 of the Local Government: Municipal Property Rates Act, 2004"

Residential Properties: For all residential properties, the municipality will not levy a rate on the first R40 000.00 of the property's market value. The R40 000.00 is inclusive of the R15 000 statutory impermissible rate as per section 17(1)(h) of the Municipal Property Rates Act.

Rates relief in respect of a category of owners of property are as follows:

Indigent owners: ...

Child headed households:

Owners who are dependent on Pension or Social Grants for their livelihood Owners of properties situated within an area affected by a disaster or any other serious adverse social or economic conditions.

Owners of residential properties with a market value lower than amount determined by the Municipality; and

Owners of agricultural properties who are bona fide farmers.

Owners of properties who are temporarily without income,

Full details of the Council resolution and rebates, reductions and exemptions specific to each category of owners of properties or owners of a specific category of properties as determined through criteria in the municipality's rates policy are available for inspection on the municipality's offices, website (www.municipality.gov.za) and public libraries within the municipality's jurisdiction.

GREATER KOKSTAD MUNICIPALITY

MUNICIPAL MANAGER: MR SIPHO ZWANE ADAM KOK THE III BUILDING, 75 HOPE STREET KOKSTAD 4700

CONTACTS: 039797 6600

PROVINCIAL NOTICE 262 OF 2022



GAZETTE LGKZNG07-2022-MAY

REGION: ALL

1) Application Number: APP0137353

3) Applicant: SF MATHABA ID NO. 8510206170086 Association: NOT AVAILABLE

5) Existing Licence Holder: NOT APPLICABLE ID NO. NOT APPLICABLE

7) Type of application: NEW OPERATING LICENCE

9) Vehicle Type: METERED TAXI

11) Region: KING CETSHWAYO

2) Gazette Number: LGKZNG07-2022-MAY

4) Applicant Address: P O BOX 41455 RICHARDS BAY 3900

6) Existing Licence Holder Address: NOT APPLICABLE

8) Operating Licence Number: NOTAVAILABLE

10) 1 X 0-8 (SEATED) + 0 (STANDING)

12.1 KZPRERC2867247 - FROM SITE NO.13362 MANDLANZINI AGRI VILLAGE PHASE 2 TO VARIOUS PRE-ARRANGED PICK-UP POINTS WITHIN A FIFTY (50KM) KILOMETERS RADIUS AND RETURN.



LGKZNG07-2022-MAY

REGION: ALL

Application Number: APP0138091

Applicant: BB MAKHANYA ID NO. 6606015389081

3)

Association: ILLOVU ADAMS TAXI ASSOCIATION

Existing Licence Holder: NOT APPLICABLE 5)

ID NO. NOT APPLICABLE

Type of application: NEW OPERATING LICENCE 7)

Vehicle Type: MINIBUS 9)

Region: NINGIZMU 1 11)

Gazette Number: LGKZNG07-2022-MAY 2)

4) **Applicant Address:** 20 ROBINHOOD ROAD AMANZIMTOTI KWA-ZULU NATAL 4126

Existing Licence Holder Address: 6)

NOT APPLICABLE

Operating Licence Number: LGKZN1103000490 8)

1 X 15 (SEATED) + 0 (STANDING) 10)

2209WC2206LS00053549 - ILLOVO TOWNSHIP TO PROSPECTION

2209WC2206LS00063349 - ILLOVO TOWNSHIP TO PROSPECTION
FROM APPROVED TAXI RANK SITUATED AT RAINBOW PARK ILLOVU TOWNSHIP, ALONG 803 TURN LEFT INTO ROAD 10570 AND CROSS ILLOVU 7
(GRAVEL ROAD) AND TURN LEFT INTO ROAD 10160 AND TURN RIGHT INTO R603 PASS KWA SHOZI STORE TURN RIGHT INTO M67, PASS SHALENI ROAD
(D995) PASS WOODHOUSE STORE INTO MOSS KOLNIK ROAD, CROSS N2 BRIDGE AND TURN LEFT INTO KINGSWAY ROAD, PASS KINGSWAY HOSPITAL
AND CROSS UMBONGITWINI RIVER AND FIND PROSPECTION ROAD PASS HOME AFFAIRS OFFICES ON THE LEFT HAND SIDE CROSS THE ROBOTS AT
THE CROSS SECTION OF JOINER ROAD AND PROSPECTION ROAD, TURN RIGHT INTO EAST THE AVE, PASS CALTEX GARAGE ON THE LEFT HAND SIDE
AND TURN RIGHT INTO JOINER ROAD SURROUNDING TOYOTA MANUFACTURING COUNTRY AND TURN LEFT INTO PROSPECTION ROAD AND TURN RIGHT INTO AN APPROVED TAXI RANK NEAR HOME AFFAIRS OFFICES AND RETURN

2209WC2206LS00053543 - ILLOVU TOWNSHIP TO DURBAN.

FROM APPROVED TAXI RANK SITUATED AT RAINBOW PARK ILLOVU TOWNSHIP SITUATED ALONG **R**03 PASS ILLOVU PROJECT MUNICIPALITY OFFICES, TURN LEFT INTO ROAD 1045, AND TURN LEFT INTO R603. TURN RIGHT INTO D995(SHELENI ROAD), PASS OLD AGRICULTURAL OFFICES, TURN LEFT INTO M37 AND FIND MOSS KOLNIK ROAD ALONG THE SAME ROAD. TURN LEFT INTO NP FREEWAY TURN LEFT INTO M4 (NORTH BOUND), TURN LEFT INTO MORE ROAD TURN RIGHT INTO WARWICK AVENUE RIGHT INTO WEST STREET RIGHT INTO MENDAD STREET AND RIGHT INTO SMITH STREET TURN RIGHT INTO WAS STREET AND RIGHT INTO SMITH STREET TURN RIGHT INTO RUSSEL STREET, TURN LEFT INTO ALEXANDRA STREET WHERE ADAMS TAXI RANK IS SITUATED AND RETURN.

(NO PICKING UP OF PASSENGERS ON WEST STREET).

12.3 2209WC2209WC00053545 - ILLOVO TOWNSHIP - ISIPINGO

22U9WCZ2U9WCUUU53545 - ILLUVO TOWNSHIP - ISIPINGO FROM ILLOVU TAXI RANK SITUATED AT RAINBOW PARK IN ILLOVU TOWNSHIP ALONG R03, TURN LEFT INTO ROAD 10570 AND CROSS ILLOVU 7 (GRAVEL ROAD) AND TURN LEFT INTO 10163 AND TURN RIGHT INTO R603 AND TURN RIGHT INTO 10080 AND TURN LEFT INTO 10070 AND TURN RIGHT INTO M37, PASS SHELENI ROAD (D995) AND PASS WOODHOUSE STORE. TURN LEFT INTO MASON ROAD, TURN RIGHT INTO OLD SOUTH COAST ROAD, PASS KWA MBONGWA STORES, CROSS UMBONGITWINI BRIDGE AND CROSS ROBOTS AND THE INTERSECTION OF M5 AND OLD SOUTH COAST ROAD, CROSS THE ROBOTS AT PLAT DRIVE AND OLD SOUTH COAST ROAD AND TURN LEFT AT THE ROBOTS AT PARDY ROAD AND TURN RIGHT INTO HILLVIEW ROAD AND TURN LEFT INTO HILLVIEW PLACE WHERE AN APPROVED TAXI IS SITUATED AND RETURN. 3)

11)



GAZETTE

LGKZNG07-2022-MAY

REGION: ALL

Application Number: APP0139221

Applicant: CT KHOZA ID NO. 6002130365083

Association: ESIKHAWINI TAXI ASSOCIATION

Existing Licence Holder: NOT APPLICABLE 5)

ID NO. NOT APPLICABLE

Region: KING CETSHWAYO

Gazette Number: LGKZNG07-2022-MAY 2)

Applicant Address: 4) RICHARDS BAY

Existing Licence Holder Address: NOT APPLICABLE 6)

Type of application: INCREASE IN CARRYING CAPACITY AND COV

Vehicle Type: MIDIBUS

8) Operating Licence Number: LGKZN0703001276

10) 1 X 22 (SEATED) + 0 (STANDING)

12.1 2207YW220B8L00179114 - ESIKHAWINI TO KWADLANGEZWA.

> FROM ESIKHAWINI AND THEREAFTER TURNING INTO MTHOMBONI ROAD ACROSS THE ROBOTS AND CARRYING STRAIGHT DI567 AND STRAIGHT ACROSS P2 (NGOYE ROAD) AND STRAIGHT INTO D361 AND THERE AFTER TURNING RIGHT TO UNGOYE UNIVERSITY, KWADLANGEZWA TAXI RANK (POST OFFICE) PICKING UP PASSENGERS AT KWADLANGEZWA TAXI RANK AND RETURN ALONG THE SAME ROUTE IN RESPECT OF ETA AND THE ROUTE DEPARTING KWADLANGEZWA TAXI RANK TO POST OFFICE, MFUNDO STREET, PICK UP AND DROP OFF PASSENGERS, STRAIGHT TO CROSS ROAD R102 TO ESIKHAWINI TAXI RANK SITUATED AT MTHOMBENI ROAD DROP OFF AND PICK UP, PASSENGERS AT ESIKHAWINI TAXI RANK AND RETURN ALONG THE SAME ROUTE IN RESPECT OF KTA, THE RETURN ROUTE FOR KTA SHALL EXACTLY BE SIMILAR AS THAT OF ETA BY DEFINITION.

2207YW2207W300050655 - ESIKHAWINI (MPEMBENI) TO RICHARDS BAY 12.2

DEPART ESIKHAWINI TAXI RANK, TURN RIGHT INTO MTHOMBONI ROAD, CARRY STRAIGHT ACROSS MDLEBE MPUMA ROBOTS ALONG **18**87 TO MPEMBENI (LEXON TEA ROOM), TURN BACK ALONG 1887, STRAIGHT DOWN THE B10 (P106), PAST MADLANKALA, TURN RIGHT INTO R34 (JOHN ROSS PARKWAY), TURN LEFT INTO WEST CENTRAL ARTERIAL, CARRY STRAIGHT TO BULLION BOULEVARD, THEN LEFT INTO TAXI CITY RANK RICHARDSBAY ALONG THE SAME ROUTE.

12.3 2207YW2207W300050647 - ESIKHAWINI TO RICHARDSBAY

> DEPART ESIKHAWINI TAXI RANK, TURN LEFT INTO MTHOMBONI ROAD, RIGHT INTO MDLEBE MPUMA (EAST), INTO MELONI (#106). CARRY STRAIGHT DOWN THE B10 (P106), PAST MADLANKALA, TURN RIGHT INTO R34 (JOHN ROSS PARKWAY), TURN LEFT WEST CENTRAL ARTERIAL CARRY STRAIGHT INTO BULLION BOULEVARD, THEN TURN LEFT INTO TAXI CITY RANK RICHARDSBAY, RETURN ALONG THE SAME ROUTE.

12.4 2207YW2207X,100050654 - ESIKHAWINI TO EMPANGENI I OT63

DEPART ESIKHAWINI RANK, TURN LEFT INTO MTHOMBONI ROAD, STRAIGHT INTO D1567, TURN RIGHT INTO N2, LEFT INTO R34 (JOHN ROSS PARKWAY), STRAIGHT INTO MAIN ROAD, OFF LOADING AT SPEEDY, TURN LEFT INTO PRESIDENT SWART AVENUE, OFF LOADING AT CENTRAL PARK, TOTAL GARAGE, TURN RIGHT INTO MAXWELL STREET, THEN LEFT INTO LOT63 TAXI RANK EMPANGENI AND RETURN ALONG THE SAME ROUTE.

2207YW2207W300050648 - ESIKHAWINI TO RICHARDS BAY VIA ALTON

2. DEPART ESIKHAWINI RANK, LEFT INTO MTHOMBONI ROAD, RIGHT INTO MDLEBE MPUMA (EAST), INTO MELONI (P106), CARRY ON STRAIGHT DOWN THE B10 (P106), PAST MADLANKALA, TURN RIGHT INTO R34 (JOHN ROSS PARKWAY), TURN RIGHT INTO ALUMINA ALLEE,100 METRES AWAY FROM THE ROAD, OFF LOADING AT BUS STOP (MARINGINI), RETURN. STRAIGHT ACROSS ALUMINA ALLEE, OFF LOADING AT AMALGAMATED, ENGINE GARAGE, IKHWEZI DEPORT BELL, SHELL GARAGE, ZOBF, DOLLAR DRIVE, TURN RIGHT AND LEFT INTO BULLION BOULEVARD AND TURN LEFT INTO TAXI RANK RICHARDSBAY, AND RETURN ALONG THE SAME

ROUTE

2207YW2207XJ00050650 - ESIKHAWINI TO EMPANGENI RAIL

DEPART ESIKHAWINI RANK, TURN LEFT INTO MTHOMBONI ROAD, CARRY STRAIGHT INTO D1567, TURN RIGHT INTO N2 (FREEWAY), TURN LEFT INTO R34 (JOHN ROSS PARKWAY), STRAIGHT INTO TANNER ROAD, OFF LOADING AT KENTUCKY, POST OFFICE, EMRICMOTORS AND TURN LEFT INTO B RANK, OFF LOADING THEN TURN INTO MAIN ROAD, TURN LEFT AND RIGHT GRANTHAM HIGHWAY, BACK INTO 834, TURN RIGHT INTO MAXWELL STREET, THEN LEFT INTO LOT63 TAXI RANK, TURN RIGHT INTO N2 (NGOYA X ROADS) STRAIGHT

TO EMPANGNI CIRCLE, LEFT INTO TANNER ROAD, THEN RIGHT INTO B-RANK, TURN RIGHT INTO TANNER ROAD, TURN LEFT INTO 834, RIGHT INTO MAXWELL STREET, LEFT INTO LOT63, TAXI RANK EMPANGENI AND RETURN ALONG THE SAME ROUTE.

2207YW2207XJ00050657 - ESIKHAWINI (PORT DUNFORD) TO EMPANGENI

DEPART ESIKHAWINI RANK TO PORT DUNFORD, ALONG 1537 TO KWAMOLI TEA ROOM AND TURN BACK ALONG 1537, TURN LEFT INTO D1597, STRAIGHT TO MASONGO X ROADS, TURN LEFT INTO MDLEBE MPUMA, RIGHT INTO MELONI (P106), CARRY STRAIGHT DOWNTHE B10 (P106), PAST MADLANKAL, TURN LEFT INTO R34 (JOHN ROSS PARKWAY), TURN LEFT INTO TANNER ROAD, OFFLOADING AT KENTUCKY, POST OFFICE, EMRIC MOTORS, LEFT INTO BANK BACK INTO MAIN ROAD, LEFT AND RIGHT INTO GRANTAM HIGHWAY, TURN RIGHT INTO MAXWELL STREET, THEN LEFT INTO LOCAL TAXY BANK EMPANCENT AND POLITICAL OF TAXY BANK EMPANCENT AND POLITI INTO LOT 63 TAXI RANK EMPANGNI, AND RETURN ALONG THE SAME ROUTE.



Existing Licence Holder: NOT APPLICABLE **ID NO.** NOT APPLICABLE

Type of application: NEW OPERATING LICENCE

GAZETTE

LGKZNG07-2022-MAY

REGION: ALL

Operating Licence Number: NOTAVAILABLE

Application Number: APP0139329

Applicant: ZA NGEMA 3) ID NO. 7505100648089 Association: NOT AVAILABLE 2) Gazette Number: LGKZNG07-2022-MAY

Applicant Address: 4) MABUYENI RESERVE ESIKHAWINI

3887

Existing Licence Holder Address: NOT APPLICABLE 6)

8)

Vehicle Type: OTHER 9)

5)

7)

1 X 0 (SEATED) 10)

Region: ZULULAND 11)

KZPRERC2864748 - SCHOLARS AND THEIR PERSONAL EFFECTS: KZPRERC2864746 - SCHOLARS AND THEIR PERSONAL EFFECTS:
NGEMA RESIDENCE, 01 MABUYENI AREA, ESIKHAWINI RESERVE TO MZINGWENYA PRIMARY SCHOOL
FROM ESIKHAWINI RESERVE, 01 MABUYENI AREA, NGEMA RESIDENCE WITH 2 LEARNERS AND TURN RIGHT THEN RIGHT TO THOKOZANI STREET
PROCEED AND TURN RIGHT TO LHLOKOHLOKO STREET PROCEED STRAIGHT AND PICK-UP3 LEARNERS AT HOUSE NUMBER409, PROCEED AND
TURN RIGHT TO NTSHONA AND TURN RIGHT TO MTHUNGULU STREET AND TURN RIGHT TO UMHLAKUVA STREET RNO PICK-UP3 LEARNERS AT
HOUSE NUMBER 374 U-TURN TO UMHLAKUVA STREET PROCEED TO THE RIGHT AND TURN RIGHT TO UMUGA STREET AND PICK-UP1 LEARNER AT
HOUSE NUMBER BG2 U-TURN TO UMHLAKUVA STREET AND TURN LEFT TO NTSHONA, PROCEED STRAIGHT TURN LEFT IMPALA STREET AND TURN
RIGHT TO IMBABALA STREET AND REACH MZINGWENYA PRIMARY SCHOOL AND DROP-OFF ALL THE LEARNERS AND WAIT FOR SCHOOL DEPARTURE. 3)



GAZETTE

LGKZNG07-2022-MAY

REGION: ALL

Application Number: APP0139342

Applicant: DLN MAPHUMULO ID NO. 8108265523087

Association: DURBAN-VERULAM TAXI ASSOCIATION

Existing Licence Holder: MS MAPHUMULO 5)

ID NO. 4610185210087

Applicant Address: 4) 105 HIGHLANDS ROAD DURBAN NORTH

4051

Existing Licence Holder Address: 6) 105 HIGHLANDS ROAD DURBAN NORTH KWA-ZULU NATAL

Operating Licence Number: LGKZN1403001454 8)

Gazette Number: LGKZNG07-2022-MAY

1 X 22 (SEATED) + 0 (STANDING) 10)

Type of application: DECEASED TRANSFER 7) Vehicle Type: BUS

9)

Region: GREATER NORTH 11)

12.1 21004R22027Q10049655 - DURBAN TO STANGER

FROM TAXI RANK 55 IN BROOK STREET, RIGHT INTO RUSSELL STREET, RIGHT INTO ALICE STREET BECOMING OLD FORT ROAD, LEFT INTO STANGER STREET BECOMING M4, LEFT ON M43 / WATSON HIGHWAY, LEFT INTO RIO2, RIGHT INTO MARKET LANE INTO TONGAAT TAXI RANK AND RETURN TO RIO2 AND PROCEED TO STANGER OR VERULAM TAXI RANK AND RETURN TO DURBAN.

2)

12.2 21004R22027Q10049654 - DURBAN TO STANGER

FROM RANKS 55 IN BROOK STREET, RIGHT INTO RUSSELL STREET, RIGHT INTO ALICE STREET BECOMING OLD FORT ROAD, LEFT INTO STANGER STREET BECOMING NORTHERN FREEWAY M4 PROCEEDING TO LEO BOYD HIGHWAY, BECOMING R998, LEFT P445, RIGHT N2, R74, LEFT INTO KING GEORGE ROAD, LEFT INTO BALCOM STREET INTO STANGER TAXI RANK, AND RETURN ALONG THE SAME ROUTE IN REVERSE.

FROM RANK 55 IN BROOK STREET, RIGHT INTO RUSSELL STREET, LEFT INTO LEOPOLD STREET BECOMING CANONGATE ROAD, RIGHT TO JOIN 18 TO SPAGHETTI JUNCTION, TAKE № NORTH, LEFT ON R74 PROCEED SAME AS IN 1A TO BALCOM STREET TAXI RANK, STANGER AND RETURN.

FROM TAXI RANK IN BALCOM STREET (STANGER) RIGHT INTO R74, ON RAMP N2 SOUTH, LEFT N3, LEFT OLD DUTCH ROAD, BECOMING ALICE STREET, RIGHT INTO GREY STREET, RIGHT INTO PRINCE EDWARD STREET, LEFT INTO BROOK STREET TAXI RANK55.

12.3 21004R2206U200049656 - DURBAN TO VERULAM

FROM RANK 62 IN PRINCE EDWARD STREET, ALONG PRINCE EDWARD STREET, LEFT INTO FIELD STREET, RIGHT INTO OLD FORT ROAD, LEFT INTO M4, LEFT OFF RAMP ON M41 PROCEED TO R102, RIGHT INTO WICK STREET, LEFT INTO IRELAND STREET TAXI RANK AND RETURN ALONG THE SAME ROUTE AS PER C BELOW.

ALTERNATIVE SAME ROUTE AS SET OUT IN 3A, ALONG M4, LEFT ON M27 / UMDLOTI LINK ROAD, PROCEED TO IRELAND STREET TAXI RANK AND RETURN ALONG THE SAME ROUTE IN REVERSE

FROM TAXI RANK IN IRELAND STREET, ALONG IRELAND STREET, RIGHT INTO WICK STREET, LEFT INTO R02 BECOMING M41, RIGHT INTO M4 STANGER STREET, PRINCE ALFRED STREET RIGHT INTO ORDNANCE ROAD, BECOMING LEOPOLD STREET, LEFT INTO GREY STREET, RIGHT INTO PRINCE EDWARD STREET INTO TAXI RANK62.



LGKZNG07-2022-MAY

REGION: ALL

Operating Licence Number: LGKZN0803000841

Gazette Number: LGKZNG07-2022-MAY

Application Number: APP0139365

Applicant: NN FAKUDE 3) ID NO. 8108270950085

Association: NONGOMA TAXI ASSOCIATION

Existing Licence Holder: PM FAKUDE ID NO. 7212255935086 5)

Existing Licence Holder Address: PO BOX 1851 6)

Applicant Address:

NONGOMA

PO BOX 1851 NONGOMA

3950

Type of application: DECEASED TRANSFER AND NEW OPERATING 7)

Vehicle Type: MINIBUS 1 X 15 (SEATED) + 0 (STANDING) 10)

Region: ZULULAND 11)

12.1 22076I2207SN10050372 - NONGOMA TO HI ABISA

FROM NONGOMA TO HLABISA AND RETURN

12.2 22076I21004R10050355 - NONGOMA TO DURBAN

> FROM AN APPROVED NONGOMA TAXI RANK, TURN RIGHT TO NONGOMA MAIN ROAD INTO R66, PROCEED ALONG R66 AND PASS ULUNDI AND FROM AN APPROVED NONGOMA TAXI RANK, TURN RIGHT TO NONGOMA MAIN ROAD INTO R6, PROCEED ALONG R66 AND PASS ULUNDI AND MELMOTH (NO DROP OR PICK UP WILL BE MADE). PROCEED INTO R34 AND PASS NDUNDULU AND TURN RIGHT INTO R66 AND PASS ESHOWE. FROM ESHOWE TOWN TURN LEFT TO TOTAL GARAGE (WHICH IS REFRESHMENT AREA. NO DROP OR PICK UP WILL BE MADE). PROCEED ALONG R6 AND PASS GINGINDLOVU (NO DROP OR PICK UP WILL BE MADE), AND PROCEED TO DOKODWENI NO N-RAMP TURN RIGHT AND JOIN NO TOLL ROAD, PASS THROUGH UMVOTI PLAZA AND PASS BALLITO AND TURN INTO RIGHT INTO M (DROP MAY BE MADE, NO PICKUPS), AND PROCEED ALONG MI TO DURBAN INTO ORDINANCE ROAD, TURN LEFT INTO SOLDIERS WAY (DROP OFF AT THE KINGS GATE), TURN RIGHT INTO LEOPOLD ROAD REACHING WARWICK AVENUE, TURN RIGHT AND (DROP CAN BE MADE AT MARKET, NO PICK-UPS. PROCEED TO ALBERT ROAD AND TURN RIGHT TO UMNGENI ROAD, AND EXIT LEFT TO OSBORNE STREET AT THE APPROVED TAXI RANK. OFF LOAD, LOAD AND RETURN ALONG THE FORWARD ROUTE IN REVERSE.

2)

4)

ALTERANTIVE ROUTE

ALTERNITIVE MOVE FROM APPROVED TAXI RANK IN NONGOMA FOLLOW ROUTE AS PER NO1 ABOVE UP TO BALLITO, PROCEED ALONG Nº TOLL ROAD THROUGH UMVOTI PLAZA AND EXIT TO R102 AT THE GATEWAY MALL TO UMNGENI ROAD, TURN LEFT AND DROP OFF AT THE DURBAN STATION, PROCEED TO LEOPOLD ROAD AND DROP OFF AT KINGS GATE AND PROCEED ALONG AS DETAILED ABOVE.

ALTERNATIVE ROUTE

FROM APPROVED TAXI RANK IN NONGOMA, PROCEED TO NO TOLL ROAD, EXITING LEFT INTO NO. PROCEED ALONG NO. EXIT TO M13. DROP-OFF AT ENGEN GARAGE, CROSS OVER TO WARWICK AVENUE, INTO ALICE ROAD (DROP WILL BE MADE AT GREY STREET), PROCEED TO AN APPROVED RANK AT OSBORNE STREET AND RETURN ALONG ROUTE NUMBER1 ABOVE.



LGKZNG07-2022-MAY

REGION: ALL

3)	Applicant: SA ZINDELA ID NO. 9206245664085 Association: IZINGOLWENI TAXI OWNERS ASSOCIATION
5)	Existing Licence Holder: ME MENDU ID NO. 4309105489083

Gazette Number: LGKZNG07-2022-MAY 2)

4) **Applicant Address:** P.O BOX 2873 KWAMAKHUTHA

4260

Existing Licence Holder Address: 6)

IZINGOLWENI

8) Operating Licence Number: LGKZN1003001400

1 X 15 (SEATED) + 0 (STANDING) 10)

Type of application: NORMAL TRANSFER Vehicle Type: MINIBUS

Application Number: APP0139403

Region: UGU-OGWINI 11) 12.1 21008S21008S00050687 - IZINGOLWENI TO EDEN STORE FROM IZINGOLWENI TAXI RANK TAKE P284 TO EDEN STORE APPROVED TAXI RANK. OFFLOAD, LOAD AND RETURN ALONG THE FORWARD ROUTE IN REVERSE 21008S21008S00050732 - FROM IZINGOLWENI TAXI RANK TAKE P284, TURN LEFT TO P57 ROAD AND INTO BIZANA TAXI RANK. OFFLOAD, LOAD AND RETURN ALONG THE FORWARD ROUTE IN REVERSE. 12.2 12.3 21008S21008S00050736 - IZINGOLWENI TO ORIBI FLATS FROM IZINGOLWENI TAXI RANK TURN TO N2-22 ORIBI FLATS AND RETURN ALONG THE SAME ROUTE 12.4 21008S2100HE10050765 - IZINGOLWENI TO PORT SHEPSTONE TAXI RANK. FROM IZINGOLWENI TAXI RANK TAKE P284, THEN TURN LEFT TO N2-22 STRAIGHT THROUGH TO PORT SHEPSTONE TAXI RANK AND RETURN ALONG THE SAME ROUTE 12.5 21008S21008S00050769 - IZINGOLWENI TO THONJENI / MAHLABATHINI. FROM IZINGOLWENI TAXI RANK, TURN LEFT TO №-22, TURN RIGHT TO D860 TO THONJENI / MAHLABATHINI AND RETURN ALONG THE SAME ROUTE. 12.6 21008S21008S00050773 - IZINGOLWENI TO THUNGWA TAXI RANK. FROM IZINGOLWENI TAXI RANK TURN LEFT TO N2-22. TURN RIGHT TO D1084 TO THUNGWA TAXI RANK. OFFLOAD. LOAD AND RETURN ALONG THE FORWARD ROUTE IN REVERSE 12.7 2209WC2209WC00050609 - IZINGOLWENI TO GCILIMA BAMBULA FROM APPROVED TAXI RANK IN IZINGOLWENI, INTO P284. PROCEED ALONG P284 INTO APPROVED TAXI RANK BAMBULA TAXI RANK, TURN LEFT TO P732 ROAD TO GCILIMA TAXI RANK, OFFLOAD, LOAD AND RETURN ALONG THE FORWARD ROUTE IN REVERSE. 12.8 22064C2206LS10050681 - IZINGOLWENI TO CHIBINI FROM APPROVED TAXI RANK IN IZINGOLWENI TURN RIGHT INTO F284,INTO N2,TURN LEFT INTO P58, TO CHIBINI TAXI RANK. OFF LOAD, LOAD AND RETURN ALONG THE FORWARD ROUTE IN REVERSE 12.9 21008S21008S00050709 - IZINGOLWENI RURAL TO HARDING FROM IZINGOLWENI TAXI RANK TURN LEFT TO N2-22.PROCEED ALONG N2-22 INTO HARDING TAXI RANK.OFFLOAD, LOAD AND RETURN ALONG THE FORWARD ROUTE IN REVERSE. 12.10 21008S21008S00050719 - IZINGOLWENI TO MARGATE FROM IZINGOLWENI TAXI RANK TAKE P284 AND TURN LEFT TO P732 AND STRAIGHT TO MARGATE TAXI RANK AND RETURN ALONG THE SAME ROUTE.

2)

4)

6)



GAZETTE

LGKZNG07-2022-MAY

REGION: ALL

- Application Number: APP0139457
- Applicant: ST MTHEMBU ID NO. 7406230324081 Association: NOT AVAILABLE 3)
- **Existing Licence Holder:** NOT APPLICABLE **ID NO.** NOT APPLICABLE 5)
- Type of application: NEW OPERATING LICENCE
- Region: KING CETSHWAYO 11)

12.1

- Vehicle Type: METERED TAXI
- Operating Licence Number: NOTAVAILABLE 8)

Existing Licence Holder Address: NOT APPLICABLE

Gazette Number: LGKZNG07-2022-MAY

1 X 0-8 (SEATED) + 0 (STANDING)

Applicant Address: PO BOX 8674 EMPANGENI RAIL

- 10)
- KZPRERC2867492 FROM H2 3820 ZAVOLO STREET ESIKHAWINI TO DIFFERENT DESTINATIONS WITHIN 50KM RADUIS AND RETURN.



LGKZNG07-2022-MAY

REGION: ALL

Application Number: APP0139766

Applicant: ID DLAMINI 3) ID NO. 5702095302085 Association: NOT AVAILABLE

Existing Licence Holder: NOT APPLICABLE **ID NO.** NOT APPLICABLE 5)

Type of application: NEW OPERATING LICENCE

Vehicle Type: MINIBUS

Region: UTHUKELA 11)

2) Gazette Number: LGKZNG07-2022-MAY

4) **Applicant Address:** SHOBA AREA VRYHEID

Existing Licence Holder Address: NOT APPLICABLE 6)

Operating Licence Number: NOTAVAILABLE 8)

1 X 12 (SEATED) + 0 (STANDING) 10)

12.1

KZPRERC2866953 - SCHOLARS AND THEIR PERSONAL EFFECTS:
DLAMINI HOUSE - SHOBA AREA VRYHEID TO THANDOKWAKHE COMBINED SCHOOL
STARTING POINT: DLAMINI HOUSE - SHOBA AREA VRYHEID, PROCEED DOWN THEN ROAD AND PICK-UP3 CHIRDREN AT KWAKHUMALO HOUSE THEN
TURN LEFT TO KWAMANQELE AND PICK-UP2 CHILDREN PROCEED TO JOIN D387 ROAD AND PICK-UP1 CHILD AT KWAMTHETHWA AND THEN
PROCEED DOWN THE SAME ROAD AND PICK-UP4 CHILDREN AT KWAMALINGA CONTINUE DOWN THE ROAD TO KWANKOSI PICK-UP1 CHILD AND
PROCEED TO KWABUTHELEZI AND PICK-UP2 CHILDREN THEN JOIN HLOBANE ROAD AND PROCEED AND TURN RIGHT TO DROP-OFF ALL CHILDREN
AND THANDOKWAKHE COMBINED SCHOOL.

IN THE AFTERNOON USE THE SAME ROUTE AS ABOVE TO PICK-UP AND DROP CHILDREN OFF AT THEIR HOMES.



LGKZNG07-2022-MAY

REGION: ALL

Application Number: APP0139767

3) Applicant: SI XABA ID NO. 9205065733087 Association: NOT AVAILABLE

Existing Licence Holder: NOT APPLICABLE 5)

ID NO. NOT APPLICABLE

Type of application: NEW OPERATING LICENCE

Vehicle Type: MINIBUS Region: UTHUKELA 11)

12.1

2) Gazette Number: LGKZNG07-2022-MAY

4) **Applicant Address:** VRYHEID

Existing Licence Holder Address: NOT APPLICABLE 6)

8) Operating Licence Number: NOTAVAILABLE

1 X 15 (SEATED) + 0 (STANDING) 10)

KZPRERC2866904 - SCHOLARS AND THEIR PERSONAL EFFECTS:
NO.3901 NEW STAND BHEKUZULU, VRYHEID TO BHEKUZULU PRIMARY SCHOOL
STARTING POINT: HOUSE NO3901 NEW STAND BHEKUZULU, VRYHEID, TURN RIGHT TO JOIN MAIN ROAD TO MPOFINI THEN TURN LEFT TO JOIN ROAD
R34 THEN PROCEED TO TURN LEFT AND THEN TURN LEFT AGAIN TO HOUSE NO5117 AND PICK-UP TWO CHILDREN, TURN AROUND TO RE-JOIN R94
THEN PROCEED TO STRETCH CRESCENT AND THEN PROCEED TO TURN LEFT AGAIN TO SASKO AREA AND PROCEED TO HOUSE NO3125 PICK-UP
ONE CHILD AND THEN PROCEED TO TURN LEFT AND THEN HOUSE NO3252 PICK-UP ONE CHILD NO 3752 PICK-UP ONE CHILD ON THE SAME
STREET AT HOUSES NO3795, 3785, 3781 PICK-UP ONE CHILD ON EACH OF THESE HOUSES THEN PROCEED TO TURN LEFT AT HOUSE NO3818 PICK-UP ONE CHILD THEN PROCEED TO TURN RIGHT ONTO THE MAIN ROAD TO HOUSE NO3428 AND HOUSE NO.3427 AND PICK-UP TWO CHILDREN THEN
PROCEED TO, JOIN HU LOBANE STREET. TURN RIGHT ONTO THE MAIN ROAD TO HOUSE NO.5412 AND PICK-UP PRE-PERIMARY SCHOOL. PROCEED TO

OF ONE CHILD THEN PROCEED TO TORN RIGHT ONTO THE MAIN ROAD TO HOUSE MO3426 AND HOUSE MO3427 AND PICK-UP TWO CHILDREN THEN PROCEED TO JOIN HLOBANE STREET, TURN RIGHT ON REPUBLIC STREET DROP-OFF ONE CHILD AT LADYBIRD PRE-PRIMARY SCHOOL, PROCEED TO VRYHEID PUBLIC PRIMARY SCHOOL AND DROP-OFF ONE CHILD THEN TURN RIGHT ONTO MARKET STREET, THEN PROCEED TO TURN LEFT ONTO LANDROST STREET AND DROP-OFF FOUR CHILDREN AT CAREBEAR PRE-SCHOOL, THEN PROCEED TO TURN LEFT TO SOUTH STREET THEN TURN RIGHT AT THE ROBOT TO JOIN STRETCH CRESCENT THEN DROP-OFF THREE CHILDREN AT AMAKHIVATHA PRIMARY SCHOOL THEN PROCEED TO TURN RIGHT AND DROP-OFF SIX CHILDREN AT BHEKUZULU PRIMARY SCHOOL.

IN THE AFTERNOON USE THE SAME ROUTE AS ABOVE TO PICK-UP AND DROP CHILDREN OFF AT THEIR HOMES.



LGKZNG07-2022-MAY

REGION: ALL

Application Number: APP0139773

Applicant: WMS MPUNGOSE 3) ID NO. 9408195543083
Association: NOT AVAILABLE

Existing Licence Holder: NOT APPLICABLE 5)

ID NO. NOT APPLICABLE

Type of application: NEW OPERATING LICENCE

Vehicle Type: MINIBUS

Region: UTHUKELA 11)

2) Gazette Number: LGKZNG07-2022-MAY

4) **Applicant Address: EMONDLO**

Existing Licence Holder Address: NOT APPLICABLE 6)

8) Operating Licence Number: NOTAVAILABLE

1 X 15 (SEATED) + 0 (STANDING) 10)

KZPRERC2866855 - SCHOLARS AND THEIR PERSONAL EFFECTS:
BLOCK D381 EMADRESINI, EMONDLO TO JUNGLE JUNKIES PRIMARY SCHOOL
STARTING POINT: BLOCK D881 EMADRESINI, EMONDLO, TURN RIGHT THEN PROCEED TO PICK-UP ONE CHILD FROM BUTHELEZI HOME THEN
PROCEED TO TURN RIGHT TO PICK-UP TWO CHILDREN FROM MABUZA HOME THEN PROCEED TO TURN LEFT AND THEN PROCEED TO B BLOCK
HOUSE NO. 1236 AND PICK-UP ONE CHILD THEN TURN RIGHT AND PROCEED TO MHLONGO HOME AND PICK-UP ONE CHILD THEN TURN RIGHT ONTO
THE MAIN ROAD IN BLOCK B AND PROCEED AND THEN TURN LEFT TO PICK-UP THREE CHILDREN FROM MDLAOSE HOME THEN PROCEED TO TURN
LEFT AND THEN PICK-UP ON CHILD FROM BUTHELEZI HOME THEN TURN LEFT, THEN RIGHT RE-JOINING MAIN ROAD PICK-UP ONE CHILD FROM ZULU
HOME THEN PROCEED ON THE SAME ROAD AND TURN LEFT AT BLOCK A AND THEN PICK-UP TWO CHILDREN FROM NDLOVU HOME THEN TURN
AROUND TO RE-JOIN THE MAIN ROAD AND THEN PROCEED TO BLOCK C AND THEN TURN RIGHT AND PICK-UP ONE CHILD FROM HADEBE HOME,
TURN AROUND TURN LEFT AND PROCEED ON THE ROAD LEAVING EMONDING EMONED. TURN LEFT JOINING 84 TO VRYHEID, PROCEED TO
TURN LEFT ENTERING LAKESIDE PARK AND PROCEED TO DROP-OFF3 CHILDREN AT LAKESIDE PARK PRIMARY SCHOOL, TURN AROUND AND
PROCEED TO TURN LEFT ON R34 TOWARDS TOWN TURN LEFT ON SOUTH STREET AND THEN RIGHT ON LANDROST STREET AND THEN DROP-OFF5
CHILDREN AT CAREBEAR CRECHE, THEN PROCEED TO BOEREN STREET AND TURN LEFT AND DROP? CHILDREN AT JUNGLE JUNKIES PRIMARY
SCHOOL. 12.1

IN THE AFTERNOON USE THE SAME ROUTE AS ABOVE TO PICK-UP CHILDREN AND DROP THEM OFF AT THEIR HOMES.



LGKZNG07-2022-MAY

REGION: ALL

1) Application Number: APP0139774

3) Applicant: HJ MTHEMBU ID NO. 5906061198084 Association: NOT AVAILABLE

5) Existing Licence Holder: NOT APPLICABLE

ID NO. NOT APPLICABLE

7) Type of application: NEW OPERATING LICENCE

9) Vehicle Type: MINIBUS

11) Region: UTHUKELA

2) Gazette Number: LGKZNG07-2022-MAY

4) Applicant Address: 58 EAST STREET VRYHEID

6) Existing Licence Holder Address:

NOT APPLICABLE

8) Operating Licence Number: NOTAVAILABLE

10) 1 X 15 (SEATED) + 0 (STANDING)

12.1

KZPRERC2867051 - SCHOLARS AND THEIR PERSONAL EFFECTS:
NO.58 EAST STREET, VRYHEID TO LAKESIDE PARK PRIMARY SCHOOL
STARTING POINT: HOUSE NO58 EAST STREET, VRYHEID, PROCEED TO TURN RIGHT ON SOUTH STREET AND AT HOUSE NO105 PICK-UP TWO
CHILDREN, PROCEED TO TURN RIGHT ONTO EMMET STREET AND THEN TURN LEFT ONTO HEREEN STREET THEN LEFT ONTO PARK STREET AND
PROCEED TO PICK-UP THREE CHILDREN FROM HOUSE NO.1309, THEN PROCEED TO UITLANDER STREET AT HOUSE NO.76 PICK-UP ONE CHILD THEN
PROCEED ON THE SAME STREET UNTIL ANDERSON STREET, TURN RIGHT AND THEN TURN RIGHT AGAIN TO NYALA STREET AND PROCEED TO PICKUP TWO CHILDREN FROM HOUSE NO.55 THEN PROCEED TO TURN LESSON STREET AND THEN LEFT ONTO ANDERSON STREET AND
PICK-UP THREE CHILDREN A HOUSE NO.76, TURN LEFT ONTO AFRIKANER STREET AND PICK-UP THREE CHILDREN FROM HOUSE NO.07 AND THEN
TURN LEFT ON EDWARD STREET AND PICK-UP ONE CHILD FROM HOUSE NO.46 THEN PROCEED TO TURN RIGHT ON HLOBANE STREET, THEN TURN
LEFT ON REPUBLIK STREET DROP-OFF TWO CHILDREN AT VRYHEID PUBLIC PRIMARY SCHOOL THEN TURN LEFT ONTO MARKET STREET AND THEN
RIGHT ON LANDDROST STREET AND THEN PROCEED TO DROP-OFF ONE CHILD AT NARDINI CONVENT SCHOOL, THEN PROCEED TO SOUTH STREET
TURN LEFT AND THEN TURN RIGHT AT THE ROBOT AND THEN RIGHT AGAIN ON TO HLABANGANI STREET AND DROP-OFF CHILDREN AT BHEKUZULU
PRIMARY SCHOOL, TURN AROUND TO RE-JOIN STREETCH CRESCENT AND TURN LEFT TO DROP-OFF3 CHILDREN AT RMAKHWAYTHA PRIMAY SCHOOL.
IN THE AFTERNOON USE THE SAME ROAD AND CROSSING R34 TO LAKESIDE PARK AND DROP-OFF3 CHILDREN AT LAKESIDE PARK PRIMARY SCHOOL.
IN THE AFTERNOON USE THE SAME ROAD AND CROSSING R34 TO LAKESIDE PARK AND DROP-OFF3 CHILDREN AT LAKESIDE PARK PRIMARY SCHOOL.
IN THE AFTERNOON USE THE SAME ROUTE AS ABOVE TO PICK-UP AND DROP CHILDREN OFF AT THEIR HOMES.



LGKZNG07-2022-MAY

REGION: ALL

Application Number: APP0139941

3) Applicant: MA MPANZA ID NO. 4208075166087

Association: NONGOMA TAXI ASSOCIATION

Existing Licence Holder: NOT APPLICABLE 5)

Vehicle Type: MINIBUS Region: ZULULAND

ID NO. NOT APPLICABLE

Type of application: NEW OPERATING LICENCE

11) 12.1 22076I21004R10050355 - NONGOMA TO DURBAN **Existing Licence Holder Address:**

8) Operating Licence Number: LKNKZN0110391

Gazette Number: LGKZNG07-2022-MAY

10) 1 X 15 (SEATED) + 0 (STANDING)

Applicant Address:

NOT APPLICABLE

PO BOX 1851

NONGOMA

FROM AN APPROVED NONGOMA TAXI RANK, TURN RIGHT TO NONGOMA MAIN ROAD INTO 1866, PROCEED ALONG R66 AND PASS ULUNDI AND MELMOTH (NO DROP OR PICK UP WILL BE MADE), PROCEED INTO R34 AND RASS NDUNDLU AND TURN RIGHT INTO R66 AND PASS SILUNDI AND MELMOTH (NO DROP OR PICK UP WILL BE MADE). PROCEED ALONG R66 AND PASS SILUNDI AND TURN RIGHT INTO R66 AND PASS SILUNDI AND WILL BE MADE). PROCEED ALONG R66 AND PASS GINGINDLOVU (NO DROP OR PICK UP WILL BE MADE), AND PROCEED TO DOKODWENI R2 ON-RAMP TURN RIGHT AND JOIN N2 TOLL ROAD, PASS THROUGH UMVOTI PLAZA AND PASS BALLITO AND TURN INTO RIGHT INTO M2 (DROP MAY BE MADE, NO PICKUPS), AND PROCEED ALONG M3 TO DURBAN INTO ORDINANCE ROAD, TURN LEFT INTO SOLDIERS WAY (DROP OFF AT THE KINGS GATE), TURN RIGHT INTO LEOPOLD ROAD REACHING WARWICK AVENUE, TURN RIGHT AND (DROP CAN BE MADE AT MARKET, NO PICK-UPS. PROCEED TO ALBERT ROAD AND TURN RIGHT TO UMNGENI ROAD, AND EXIT LEFT TO OSBORNE STREET AT THE APPROVED TAXI RANK. OFF LOAD, LOAD AND RETURN ALONG THE FORWARD ROUTE IN

2)

4)

6)

ALTERANTIVE ROUTE

RECENTIVE MODE TAXI RANK IN NONGOMA FOLLOW ROUTE AS PER NO1 ABOVE UP TO BALLITO, PROCEED ALONG NO TOLL ROAD THROUGH UMVOTI PLAZA AND EXIT TO RIO2 AT THE GATEWAY MALL TO UMNGENI ROAD, TURN LEFT AND DROP OFF AT THE DURBAN STATION, PROCEED TO LEOPOLD ROAD AND DROP OFF AT KINGS GATE AND PROCEED ALONG AS DETAILED ABOVE.

FROM APPROVED TAXI RANK IN NONGOMA, PROCEED TO NZ TOLL ROAD, EXITING LEFT INTO N3. PROCEED ALONG N3, EXIT TO M13. DROP-OFF AT ENGEN GARAGE, CROSS OVER TO WARWICK AVENUE, INTO ALICE ROAD (DROP WILL BE MADE AT GREY STREET), PROCEED TO AN APPROVED RANK AT OSBORNE STREET AND RETURN ALONG ROUTE NUMBER1 ABOVE.

12.2 22076I2202BQ10050359 - NONGOMA TO NEWCASTLE

FROM NONGOMA TAXI RANK, TURN LEFT INTO 1618, PROCEED ALONG R618 TO NGOME (DROP ONLY), AND TURN LEFT INTO 169, AND CROSS OVER TO R33 ALONG VRYHEID. PROCEED ALONG R33 AND BLOOD RIVIER T-JUNCTION TURN RIGHT INTO 1634 PROCEED ALONG R34 TO UTRECHT (DROP CAN BE MADE ONLY). PROCEED ALONG R34 AND PASS OSIZWENI AND MADADENI (NO DROP ONLY) AND PROCEED TO NEWCASTLE, INTO NEWCASTLE TAXI RANK. OFF LOAD, LOAD AND RETURN ALONG THE FORWARD ROUTE IN REVERSE.

12.3 22076I2207J510050360 - NONGOMA TO VRYHEID

FROM NONGOMA TAXI RANK, TURN LEFT INTO R618, PROCEED ALONG R618 TO NGOME (DROP CAN BE MADE ONLY), PROCEED ALONG R618 AND TURN LEFT INTO R69, PROCEED ALONG TO VRYHEID TAXI RANK. OFFLOAD, LOAD AND RETURN ALONG FORWARD ROUTE IN REVERSE.

12.4 22076I22076I00050361 - NONGOMA TO PONGOLA

> FROM NONGOMA TAXI RANK, TURN RIGHT INTO R66, PROCEED ALONG R66 AND PASS MAHLANGASI (DROP CAN BE MADE), AND PROCEED TO MAGUDU ALONG R66, AT THE T JUNCTION TURN LEFT ALONG № ROAD, ENTERING TOWN, AND TURN RIGHT TO THE APPROVED TAXI RANK IN PONGOLA. OFF-LOAD, LOAD AND RETURN ALONG FORWARD ROUTE IN REVERSE.

22076I22077Z10050362 - NONGOMA TO MKHUZE 12.5

> FROM NONGOMA TAXI RANK, TURN LEFT TO MAIN ROAD AND PROCEED TO THE JUNCTION AND TAKE RIGHT ALONG 1818 AT SIPHAMBANWENI, TURN LEFT ALONG P234, AND PASS EKUTHOKOZENI (PICK-UPS IS MADE SUBJECT TO CONDITION 5 BELOW), PROCEED ALONG P234 TO N2 AND CROSS OVER TO N2 TO MKHUZE MAIN ROAD AND TURN LEFT TO APPROVED TAXI RANK AT MKHUZE. OFFLOAD AND LOAD RETURN ALONG THE FORWARD PROVED TAXI RANK AT MKHUZE. ROUTE IN REVERSE

12.6 22076I2207XJ10050363 - NONGOMA TO EMPANGENI

FROM NONGOMA TAXI RANK TURN LEFT TO THE MAIN ROAD AT THE JUNCTION TURN RIGHT ALONG 1818, AND PASS ALONG BUXEDEN AND HLABISA (NO PICK AND DROP MADE), PROCEED TO MATUBATUBA, AT THE 12 JUNCTION, TURN RIGHT INTO N2 AND PROCEED TO RICHARDS BAY (DROP IS MADE, NO PICK UPS). PROCEED ALONG R34 TO EMPANGENI AND DROP OFF ONLY PASSENGERS ATB' RANK AND PROCEED TO 'A' RANK. OFF-LOAD, LOAD AND RETURN ALONG THE FORWARD ROUTE IN REVERSE.

FROM NONGOMA TAXI RANK, TURN RIGHT ALONG R66 AND PASS ULUNDI (NO PICK OR DROP) AND PROCEED TO MELMOTH ALONG R66 AND DROP WILL BE MADE ONLY. PROCEED ALONG R34 TO NDUNDULU (DROP ONLY), AND PROCEED ALONG R34 TO EMPANGENI. OFFLOAD AND LOAD AT EMPANGENI 'A' RANK AND RETURN ALONG THE FORWARD ROUTE IN REVERSE.

2207612206YH10050369 - FROM NONGOMA TO ULUNDI AND RETURN 12.7

2207612206WA10050370 - FROM NONGOMA TO MANDINI AND RETURN 12.8

22076122074410050371 - FROM NONGOMA TO MTUBATUBA AND RETURN 12.9

12.10 2207612207SN10050372 - NONGOMA TO HLABISA

FROM NONGOMA TO HLABISA AND RETURN



LGKZNG07-2022-MAY REGION: ALL

1)	Application Number: APP0139944	2)	Gazette Number: LGKZNG07-2022-MAY	
3)	Applicant: SR SHANGE ID NO. 7608055656089 Association: THEMBALABATHETHWA TAXI ASSOCIATION	4)	Applicant Address: P.O. BOX 2175 EMPANGENI	
5)	Existing Licence Holder: NOT APPLICABLE ID NO. NOT APPLICABLE	6)	3880 Existing Licence Holder Address: NOT APPLICABLE	
7)	Type of application: NEW OPERATING LICENCE	8)	Operating Licence Number: NOTAVAILABLE	
9)	Vehicle Type: MINIBUS	10)	1 X 14 (SEATED) + 0 (STANDING)	
11)	Region: KING CETSHWAYO			
12.1	.1 2207XJ22074410054668 - DONDOTHA TO MTUBATUBA FROM DONDOTHA TAXI RANK, ALONG WITH GRAVEL ROAD TO NKANYEZI, STRAIGHT, PICK UP AND DROP OFF PASSENGERS, AND PHATHANE STORE, PICK UP AND DROP OFF PASSENGERS, SHWASHWENI STORE, PICK AND DROP OFF PASSENGERS, CINCI STORE, PICK UP AND DROP OFF PASSENGERS, JOIN N2 NORTH, STRAIGHT TO MTUBATUBA AND BACK ON THE SAME ROUTE AND LOAD.			
12.2	2207XJ2207W300054694 - DONDOTHA TO RICHARDS BAY FROM DONDOTHA TAXI RANK TO RICHARDS BAY CBD TAXI RANK, PASS BHUBHUBHU SCHOOL, PICK UP AND DROP OFF PASSENGERS, ALONG GRAVE ROAD, PASS THANDAZA STORE, PICK UP AND DROP OFF PASSENGERS, PROCEED TO KWAMBONAMBI VILLAGE AND ENTER TO 12 AT INTERSECTION OF MTUBATUBA AND SLOVO VILLAGE AND EMPANGENI, PROCEED TO NSELENI AND RICHARDS BAY INTERSECTION, TURN TO RICHARDS BAY TAXI RANK, PICK UP AND DROP OFF PASSENGERS.			
12.3	2207XJ2207W300054698 - PHATHANE TO RICHARDS BAY FROM PHATHANE STORE TO RICHARDSBAY, PASS NKANYEZI STORE, PICK UP AND DROP OFF PASSENGERS AT DONDOTHA TAXI RANK, ALONG WITH GRAVEL ROAD, PASS LAMULA VILLAGE, PICK UP AND DROP OFF PASSENGERS, CROSS TO NSELENI TOWNSHIP, PASS NSELENI TAXI RANK, STRAIGHT TO RICHARDSBAY RANK AND BACK ON THE SAME ROUTE WITH LOAD.			
12.4	2207XJ2207XJ00054695 - EFUYENI TO EMPANGENI FROM EFUYENI WARD 13 VILLAGE TO EMPANGENI LOT63 RANK, PASS MAKHWEZINI STORE, PICK UP AND DROP OFF PASSENGERS, SHAYAMOYA VILLAGE, PICK UP AND DROP OFF PASSENGERS, NTUTHUNGA VILLAGE, DONDOTHA TAXI RANK, PICK UP AND DROP OFF PASSENGERS AND BACK AT THE SAME ROUTE LOAD.			
12.5	2207XJ2207XJ00054696 - PHATHANE TO EMPANGENI FROM PHATHANE STORE TO EMPANGENI LOT63 RANK, VIA NKANYEZI STORE, PICK UP AND DROP OFF PASSENGERS, BHUBHUBHU SCHOOL, PICK AND DROP OFF PASSENGERS, MBABE STORE, PICK UP AND DROP OFF PASSENGERS, ZONZA, PICK UP AND DROP OFF ALONG WIOTH OLD MTUBATUBA GRAVEL ROAD TO MABHUYENI STORE. STRAIGHT TO EMPANGENI. LOT63 TAXI RANK. BACK WITH SAME ROUTE WITH LOAD.			
12.6	2207XJ2207XJ00054697 - PHATHANE TO EMPANGENI FROM PHATHANE STORE TO EMPANGENI LOT63 RANK, PASS NKANYEZI STORE, PICK UP AND DROP OFF PASSENGERS, BHUBHUBHU SCHOOL, PICK AND DROP OFF PASSENGERS, MBABE STORE, PICK UP AND DROP OFF PASSENGERS, ZONZA, PICK UP AND DROP OFF ALONG WIOTH OLD MTUBATUBA GRAVEL ROAD TO MABHUYENI STORE, STRAIGHT TO EMPANGENI, LOT63 TAXI RANK, BACK WITH SAME ROUTE WITH LOAD.			



LGKZNG07-2022-MAY

REGION: ALL

Application Number: APP0139970

Applicant: ID DLAMINI 3) ID NO. 5702095302085 Association: NOT AVAILABLE

Existing Licence Holder: NOT APPLICABLE **ID NO.** NOT APPLICABLE 5)

Type of application: NEW OPERATING LICENCE

Vehicle Type: MINIBUS

Region: UTHUKELA 11)

2) Gazette Number: LGKZNG07-2022-MAY

Applicant Address: 4) SHOBA AREA VRYHEID

Existing Licence Holder Address: NOT APPLICABLE 6)

Operating Licence Number: NOTAVAILABLE 8)

1 X 15 (SEATED) + 0 (STANDING) 10)

12.1

KZPRERC2866806 - SCHOLARS AND THEIR PERSONAL EFFECTS:
KWADLAMINI, ESHOBA AREA TO THANDOKWAKHE PRIMARY SCHOOL
STARTING POINT: KWADLAMINI, ESHOBA AREA, TURN RIGHT AND THEN PROCEED DOWN THE ROAD THEN PICK-UP ONE CHILD FROM LUVUNO HOME,
TURN RIGHT THEN PROCEED TO MBATHA HOME AND PICK O-NE CHILD THEN PROCEED ON THE SAME ROAD AND PICK-UP TWO CHILDREN FROM
KHUMALO HOME THEN TURN RIGHT AND PICK-UP ONE CHILD FROM NHLEKO HOME ON THE SAME ROAD PICK-UP ONE CHILD FROM MAFUMISA HOME
THEN TURN RIGHT TO JOIN HLOBANE ROAD, THEN TURN RIGHT TO DROP-OFF CHILDREN AT THANDOKWAKHE PRIMARY SCHOOL.
IN THE AFTERNOON USE THE SAME ROUTE TO PICK-UP AND DROP-OFF CHILDREN AT THEIR HOMES.



LGKZNG07-2022-MAY

REGION: ALL

Application Number: APP0139972

3) Applicant: A XULU ID NO. 5909070237083
Association: NOT AVAILABLE

Existing Licence Holder: NOT APPLICABLE **ID NO.** NOT APPLICABLE 5)

Vehicle Type: MINIBUS 9)

Type of application: NEW OPERATING LICENCE 7)

Region: UTHUKELA 11)

2) Gazette Number: LGKZNG07-2022-MAY

4) **Applicant Address:** 12 PINE STREET LAKESIDE PARK VRYHEID 3100

Existing Licence Holder Address: 6) NOT APPLICABLE

Operating Licence Number: NOTAVAILABLE 8)

1 X 15 (SEATED) + 0 (STANDING) 10)

KZPRERC2866757 - SCHOLARS AND THEIR PERSONAL EFFECTS:

KZPRERC2866757 - SCHOLARS AND THEIR PERSONAL EFFECTS:
12 PINE STREET, LAKESIDE PARK VRYHEID TO NARDINI CONVENT SCHOOL
STARTING POINT:12 PINE STREET, LAKESIDE PARK VRYHEID, TURN RIGHT TO JOIN THE MAIN STREET THEN PROCEED TO TURN RIGHT ON R4
MELMOTH ROAD THEN PROCEED TO TURN LEFT ON SOUTH STREET AND THEN RIGHT ON WEST STREET, TURN LEFT ON HEREEN STREET THEN
TURN LEFT ONTO PARK STREET HOUSE NO.103 AND PICK-UP ONE CHILD THEN TO HOUSE NO.107 PICK-UP ONE CHILD AND THEN THEN PROCEED TO
HOUSE NO.110 AND PICK-UP ANOTHER CHILD, PROCEED TO TURN LEFT INTO BLESBOK STREET HOUSE NO.38 AND PICK-UP ONE CHILD THEN TURN
ON ELAND STREET HOUSE NO.09 AND PICK-UP TWO CHILDREN THEN TURN AROUND TO JOIN ANDERSON STREET THEN TURN LEFT, CONTINUE TO
TURN LEFT ON AFRIKANER STREET THEN PROCEED TO EMMET STREET HOUSE NO.257 AND PICK-UP ONE CHILD THEN PROCEED TO TURN LEFT ON
CHURCH STREET AT HOUSE NO.150 AND PICK-UP ONE CHILD THEN PROCEED ON THE SAME STREET AT HOUSE NO.87 AND PICK-UP ONE CHILD THEN
TURN RIGHT TO HLOBANE STREET THEN PROCEED TO PICK-UP THREE CHILDREN FROM HOUSE NO.107 THEN PROCEED TO TURN RIGHT INTO
REPUBLIEK STREET AND DROP-OFF 8 CHILDREN AT VRYHEID PUBLIC PLIMARY SCHOOL THEN PROCEED TO LADYBIRD PRE-PRIMARY AND DROP-OFF
6 CHILDREN THEN TURN RIGHT ONTO CHURCH STREET, TURN LEFT ONTO EAST STREET AND THEN PICK-UP ONE CHILD THEN LEFT INTO AFRIKANER
STREET AND THEN RIGHT INTO LANDROST STREET AND DROP-OFF ONE CHILD AT NARDINI CONVENT SCHOOL.
IN THE AFTERNOON USE THE SAME ROUTE AS ABOVE TO PICK UP CHILDREN AND DROP THEM OFF AT THEIR HOMES.



LGKZNG07-2022-MAY

REGION: ALL

Application Number: APP0139974

Applicant: A XULU 3) ID NO. 5909070237083
Association: NOT AVAILABLE

Existing Licence Holder: NOT APPLICABLE **ID NO.** NOT APPLICABLE 5)

Vehicle Type: MINIBUS 9)

Type of application: NEW OPERATING LICENCE 7)

Region: UTHUKELA 11)

4) **Applicant Address:** 12 PINE STREET LAKESIDE PARK VRYHEID 3100

Existing Licence Holder Address: 6) NOT APPLICABLE

Operating Licence Number: NOTAVAILABLE 8)

Gazette Number: LGKZNG07-2022-MAY

1 X 12 (SEATED) + 0 (STANDING) 10)

KZPRERC2866708 - SCHOLARS AND THEIR PERSONAL EFFECTS:

KZPRERC2866708 - SCHOLARS AND THEIR PERSONAL EFFECTS:
12 PINE STREET, LAKESIDE PARK VRYHEID TO PIXIELAND PRE SCHOOL
STARTING POINT: 12 PINE STREET, LAKESIDE PARK VRYHEID, TURN RIGHT ONTO MAIN ROAD AND THEN TURN LEFT ON OAK STREET AND PICK-UP
TWO CHILDREN AT HOUSE NO.46, PROCEED TO HOUSE NO.57 AND PICK-UP ONE CHILD THEN TURN RIGHT ONTO FIG STREET THEN PROCEED TO
HOUSE NO.66 AND PICK-UP TWO CHILDREN THEN TURN LEFT ONTO PINE STREET PICK-UP ONE CHILD AND THEN TURN AROUND AND RE-JOIN OAK
STREET AND PROCEED TO HOUSE NO.92 OAK AND PICK-UP ONE CHILD THEN TURN LEFT AND THEN PROCEED TO TURN LEFT JOIN R4 AND
PROCEED TO VRYHEID TOWN USING EAST STREET TURN LEFT ON SOUTH STREET AND PICK-UP TWO CHILDREN AT HOUSE NO.188 THEN PROCEED
TO TURN RIGHT ON WEST STREET, TURN LEFT ON BOEREN STREET AND THEN RIGHT ON EMMET STREET AND DROP-OFF5 CHILDREN AT JUNGLE
JUNKIES THEN PROCEED TO TURN LEFT ON MARKET STREET AND TURN RIGHT ON REPUBLIEK STREET AND DROP-OFF6 CHILDREN AT PIXIELAND
PRES SCHOOL

2)

IN THE AFTERNOON USE THE SAME ROUTE AS ABOVE TO PICK UP CHILDREN AND DROP THEM OFF AT THEIR HOMES.



LGKZNG07-2022-MAY

REGION: ALL

Application Number: APP0139990

Applicant: JN MCHUNU 3) ID NO. 8610305305086
Association: NOT AVAILABLE

Existing Licence Holder: NOT APPLICABLE 5)

ID NO. NOT APPLICABLE

Type of application: NEW OPERATING LICENCE

Vehicle Type: MINIBUS

Region: UTHUKELA 11)

2) Gazette Number: LGKZNG07-2022-MAY

4) **Applicant Address:**

4368 NEWSTANDS BHEKUZULU **VRYHEID**

Existing Licence Holder Address: NOT APPLICABLE 6)

Operating Licence Number: NOTAVAILABLE 8)

1 X 9 (SEATED) + 0 (STANDING) 10)

12.1

KZPRERC2866659 - SCHOLARS AND THEIR PERSONAL EFFECTS:
4368 NEW STANDS, BHEKUZULU, VRYHEID TO CAREBEAR CRECHE
STARTING POINT:4368 NEW STANDS, BHEKUZULU, VRYHEID, TURN RIGHT AND THEN PROCEED TO MPOFINI AREA BHEKUZULU NEW LOCATION, THEN
PROCEED TO TURN RIGHT TO HOUSE NO.2957 AND PICK-UP TWO LEARNERS, ON THE SAME ROAD HOUSE NO.2954 PICK-UP TWO CHILDREN THEN
PROCEED TURN RIGHT THEN PROCEED ON THAT ROAD TO HOUSE NO.5957 AND PICK-UP TWO CHILDREN THEN PROCEED TO HOUSE NO.5955 PICKUP TWO CHILDREN ON THE SAME STREET HOUSE NO.5650 PICK-UP ONE CHILD THEN PROCEED AND TURN LEFT TO HOUSE NO.6132 AND PICK-UP
TWO CHILDREN THEN PROCEED ON THE DIRT ROAD PASSING MPOFINI SCHOOL, JOIN STRETCH CRESCENT AND THEN PASS 874 GOING TO
LAKESIDE PARK, DROP-OFF THREE CHILDREN AT LAKESIDE PARK PRIMARY SCHOOL THEN PROCEED TO TURN AROUND TO JOIN 84 THEN TO
STRETCH CRESCENT DROP-OFF FOUR CHILD AT AMAKHWATHA PRIMARY SCHOOL, PROCEED UNTIL THE ROBOT, TURN LEFT ONTO SOUTH STREET,
PROCEED TO LANDROST STREET AND DROP-OFF FIVE CHILDREN AT CAREBEAR CRECHE.
IN THE AFTERNOON USE THE SAME ROUTE TO PICK-UP AND DROP THE CHILDREN OFF AT HOMES.

This gazette is also available free online at www.gpwonline.co.za

3)



GAZETTE

I GKZNG07-2022-MAY

REGION: ALL

Application Number: APP0140020

Applicant: SL MBONANE

ID NO. 9407175244084
Association: MASIHAMBISANE BARA BUFFALO FLATS T.A

Existing Licence Holder: NOT APPLICABLE ID NO. NOT APPLICABLE 5)

- Type of application: NEW OPERATING LICENCE 7)
- Vehicle Type: MINIBUS 91
- Region: AMAJUBA 11)

- Gazette Number: LGKZNG07-2022-MAY 2)
- **Applicant Address:** 4) O BOX11067 AMAJUBA NEWCASTLE 2940
- **Existing Licence Holder Address:** 6)

NOT APPLICABLE

Operating Licence Number: LGKZN0103000096 8)

1 X 15 (SEATED) + 0 (STANDING) 10)

12.1 2202BQ2202BQ00055680 - MDAKANE TO NEWCASTLE PROM MDAKANE TAXI RANK JOIN ROAD P272, ANNADALE MINE, ROOI POINT FARM, SHARPSTONE LAKE, KALVLAKTE, MBABANE, EMOYENI, NTENDEKA, HAALBOOM, JOIN P296 NINE MILES JOIN P283, CAVAN FARM, KWAMATHUKUZA JOIN N1 VIA EMMASOTSHENI ENTER ALLEN ST, TURN LEFT KIRKLAND STREET, TURN RIGHT VOORTREKKER ST, TURN LEFT TERMINUS ST ENTER APPROVED NEWCASTLE TAXI RANK AND RETURN.

12.2 2202BQ2100HB10055687 - NEWCASTLE TO EMPANGENI 2202802100HB10035087 - NEWCASTLE TO EMPANGENI
FROM NEWCASTLE TAXI RANK PROCEED ACROOS TERMINUS STREET INTO VOORTREKKER STREET, TURN LEFT AT KIRKLAND STREET, TURN RIGHT
AT ALLEN STREET PROCEED STRAIGHT VIA ARBOR PARK SURBURB, TURN LEFT N1 ROAD PROCEED STRAIGHT TURN RIGHT TO P483 ROAD, VIA
BLAAUBOSCH OSIZWENI TO UTRECHT, TURN RIGHT AT UTRECHT ROAD INTERSECTION ENTER R34 ROAD PROCEED STRAIGHT, TURN LEFT AT
BLOODRIVER ENTER R33 ROAD AND CROSS ROADS STRAIGHT VIA STILWATER BP GARAGE ON ROAD TO VRYHEID, TURN RIGHT ACROSS ROADS

BEFORE ENTERING VRYHEID PROCEED ON R34 ROAD VIA VRYHEID. PROCEED STRAIGHT VIA ULUNDI, VIA MELMOTH, TURN LEFT AT ENKWALINI NDUNDULU AREA. PROCEED STRAIGHT ON R34 ENTER EMPANGENI TAXI RANK. RETURN SAME ROUTE TO NEWCASTLE. 2202BQ22068T10055703 - NEWCASTLE TO PIETERMARITZBURG 12.3 ZEDUZUZUBURUNUN KANASILE TO FILLINIKKI IZUBURU TERMINUS STREET, ENTER VOORTREKKER STREET, TURN LEFT TO KIRKLAND STREET FROM NEWCASTLE APPROVED TAXI RANK PROCEED ACROSS TERMINUS STREET, ENTER VOORTREKKER STREET, TURN LEFT TO N11, TURN LEFT TO HELPMEKKAR ROAD, TURN RIGHT TO PETERS ROAD THROUGH INDUSTRIAL, TURN RIGHT TO PETERS ROAD TURN RIGHT TO COLENSO ROAD, ROAD TURN RIGHT TO PETERS ROAD STREET ENTER PIETERMARITZBURG APPROVED TAXI RANK. RETURN WITH THE SAME ROUTE TO NEWCASTLE.

2202BQ2202BQ00055682 - MDAKANE TO NEWCASTLE

FROM MDAKANE APPROVED TAXI RANK JOIN P38 ROAD PICK AND DROP KILKEEL, MFUNDWENI, FAIBREEZE JOIN P296 JOKIS, SPRINGBOK, NAAS FARM, KWARAMLAN, MAFAHLAWANE, UBUHLEBOMZINYATHI, TOP RANK 1296, 42 COMPLEX OFFLOADING AND LOADING AT ALL POINTS, NINE MILES JOIN P483, CAVAN FARM PICK AND DROP PROCEED TO KWAMATHUKUZA TURN RIGHT ASIPHEPHE DRIVE. ENTER INDUSTRIAL AREA PASS IN JOIN ALBERT STREET, TURN LEFT KIRKLAND STREET, TURN RIGHT VOORTREKKER ST, TURN LEFT TERMINUS ST ENTER TAXI RANK AND RETURN TO SUTHERLAND ST, TURN LEFT YORK ST OR HOSPITAL ST AND TURN RIGHT ALLEN STREET. RESCTRICTIONS ? NO RESTRICTION TO AND FROM.

12.5 2202BQ2206LS10055685 - NEWCASTLE TO DURBAN.

FROM NEWCASTLE APPROVED TAXI RANK, PROCEED ACROSS TERMINUS ST, TURN RIGHT AT VOORTREKKER STREET, TURN LEFT TO KIRKLAND STREET, TURN RIGHT ENTER ALLEN STREET PROCEED STRAIGHT, TURN RIGHT TO N1, TURN LEFT TO HELPMEKKAR, TURN RIGHT TO PETERS ROAD TURN RIGHT COLENSO ROAD, TURN LEFT TO A103, TURN LEFT TO N3, PROCEED TO MOOIRIVER TOLLGATE, MARIANHILL TOLLGATE, VIA PINETOWN. TURN LEFT TO ALICE STREET TURN LEFT TO ALBERT ROAD, UMNGENI ROAD AND OSBORN ROAD. RETURN WITH THE SAME ROUTE TO NEWCASTLE.

12.6 2202BQ2207WL10055701 - NEWCSATLE TO PONGOLA.

> FROM NEWCASTLE TAXI RANK PROCEED STRAIGHT ACROSS TERMINUS STREET INTO VOORTREKKER STREET. TURN LEFT AT KIRKLAND STREET FROM NEWCASTLE TAX RANK PROCEED STRAIGHT ACROSS TERMINUS STREET INTO VOORTREKKER STREET, TURN LEFT AT KIRKLAND STREET TURN RIGHT AT ALLEN STREET (MAIN STREET) PROCEED STRAIGHT TURN RIGHT AT ALLEN STREET (MAIN STREET) PROCEED STRAIGHT TURN RIGHT INTO R483 VIA OSIZWENI TO UTRECH, TURN RIGHT UTRECHT ROAD INTERSECTION ENTER R34 ROAD PROCEED STRAIGHT, TURN LEFT AT BLOODRIVER ROAD INTERSECTION ENTER R33 AND R34 PROCEED STRAIGHT STRAIGHT VIA STILWATER BP GARAGE, TURN RIGHT AT CROSS-ROAD BEFORE REACHING VRYHEID PROCEED ON R34 VIA BHEKUZULU TOWNSHIP ENTER R98 ROAD, LOUWSBURG, TURN LEFT AT ROAD INTERSECTION ENTER R96 ROAD VIA MAGUDU, TURN LEFT ENTER N2 ROAD PROCEED STRAIGHT ENTER PONGOLA TAXI RANK, RETURN SAME ROUTE TO NEWCASTLE.

12.7 2202BQ2202DH10055702 - NEWCASTLE TO LADYSMITH

> FROM NEWCASTLE APPROVED TAXI RANK PROCEED ACROSS TERMINUS STREET ENTER VOORTREKKER STREET, TURN LEFT AT KIRKLAND STREET. TURN RIGHT ENTER ALLEN STREET TURN RIGHT TO M11 JOIN CRAWCHAW STREET, TURN LEFT ENTERLADYSMITH APPROVED TAXI RANK RETURN WITH THE SAME ROUTE TO NEWCASTLE.

12.8 2202BS2202BQ00055826 - OSIZWENI TO KWA-MDAKANE.

FROM OSIZWENI (TOP - RANK) P296 ROAD PASS UBUHLEBOMZINYATHI,MAFAHLAWANE,KWARMLAN,NAAS FARM,SPRINGBOK,JKIS JOIN 188 ROAD FAIRBREEZE,MFUNDWENI,KILKEEL TO APPROVED MDAKANE TAXI RANK.DIRECT AND RETURN.

12.9 2207B52202BQ00189217 - KWAMDAKANE TO NEWCASTLE.

FROM MDAKANE APPROVED TAXI RANK JOIN P38 ROAD PICK AND DROP KILKEEL, MFUNDWENI, FAIBREEZE JOIN P296 JOKIS, SPRINGBOK, NAAS FARM, KWARAMLAN, MAFAHLAWANE, UBUHLEBOMZINYATHI, TOP RANK 1296, 42 COMPLEX OFFLOADING AND LOADING AT ALL POINTS, NINE MILES JOIN P483, CAVAN FARM PICK AND DROP PROCEED TO KWAMATHUKUZA TURN RIGHT ASIPHEPHE DRIVE. ENTER INDUSTRIAL AREA PASS M JOIN ALBERT STREET, TURN LEFT KIRKLAND STREET, TURN RIGHT VOORTREKKER ST, TURN LEFT TERMINUS ST ENTER TAXI RANK AND RETURN TO SUTHERLAND ST, TURN LEFT YORK ST OR HOSPITAL ST AND TURN RIGHT ALLEN STREET. RESTRICTIONS: NO RESTRICTION TO AND FROM.

12.10 2207B52202BQ00189222 - MDAKANE TO NEWCASTLE.

> FROM MDAKANE APPROVED TAXI RANK JOIN P38 ROAD PICK AND DROP KILKEEL. MFUNDWENI, FAIBREEZE JOIN P296 JOKIS.SPRINGBOK, NAAS FROM INDAMENTA AFFROVED TAM RAINS JOIN 93 ROAD FICK AND DAVID FICKED, INFORMENT, PAIDREES SIDIN 2393 JOINS, STRINGSON, INDAG FARM, KWARAMLAN, MAFAHLAWANE, UBUHLEBOMZINYATHI, TOP RANK 1896, 42 COMPLEX OFFLOADING AND LOADING AT ALL POINTS, NINE MILES JOIN P483, CAVAN FARM PICK AND DROP PROCEED TO KWA MATHUKUZA TURN RIGHT ASIPHEPHE DRIVE. ENTER INDUSTRIAL AREA PASS MI JOIN ALBERT STREET, TURN LEFT KIRKLAND STREET, TURN RIGHT VOORTREKKER ST, TURN LEFT TERMINUS ST ENTER TAXI RANK AND RETURN TO SUTHERLAND ST, TURN LEFT YORK ST OR HOSPITAL ST AND TURN RIGHT ALLEN STREET. RESCTRICTIONS? NO RESTRICTION TO AND FROM.

220BG82202BQ10192394 - MDAKANE TO NEWCASTLE.

FROM MDAKANE TAXI RANK JOIN ROAD P272, ANNADALE MINE, ROOI POINT FARM, SHARPSTONE LAKE, KALVLAKTE, MBABANE, EMOYENI, NTENDEKA, HAALBOOM, JOIN P296 NINE MILES JOIN P283, CAVAN FARM, KWAMATHUKUZA JOIN N1VIA EMMASOTSHENI ENTER ALLEN ST, TURN LEFT KIRKLAND STREET, TURN RIGHT VOORTREKKER ST, TURN LEFT TERMINUS ST ENTER APPROVED NEWCASTLE TAXI RANK AND RETURN. RESTRICTION NO RESTRICTION TO AND FROM. OFFLOADING AND LOADING AT ALL POINTS.



LGKZNG07-2022-MAY

REGION: ALL

1) Application Number: APP0140101

3) Applicant: AL MATSHETSHE ID NO. 7508175886089

Association: UMZIMKULU UNCEDO SERVICE TAXI ASSOCIATION

5) Existing Licence Holder: NOT APPLICABLE ID NO. NOT APPLICABLE

7) Type of application: NEW OPERATING LICENCE

9) Vehicle Type: MINIBUS

11) Region: HARRY GWALA

2) Gazette Number: LGKZNG07-2022-MAY

4) Applicant Address: PO BOX 223 FRANKLIN 4706

6) Existing Licence Holder Address: NOT APPLICABLE

8) Operating Licence Number: NOTAVAILABLE

10) 1 X 15 (SEATED) + 0 (STANDING)

12.1 3100LL21009Z10047953 - UMZIMKULU TO KOKSTAD.

FROM UMZIMKULU TAXI RANK TURN RIGHT JOIN 7676 PROCEED AND PASS CLYDSDALE J.S.S. PROCEED AND PASS IBISI/SHIP PROCEED PASS RIETVLEI LOCATION PROCEED AND PASS, NGQUMARHENI JUNCTION PROCEED AND TURN RIGHT JOIN 766, PASS WIMPY PROCEED AND JOIN HOPE STREET PROCEED TURN RIGHT JOIN DOWER STREET TO KOKSTAD TAXI RANK AND RETURN ON THE SAME ROUTE.

12.2 320All 12059,110047061 - RIVERSIDE TO JOHANNESBURG

FROM UMZIMKHULU RIVERSIDE TAXI RANK PASS CREIGHTON JOIN R612 TURN LEFT PROCEED DONNYBROOK TURN RIGHT JOIN R617 PASS BULWER PROCEED TURN LEFT JOIN N3 PASS MOOI RIVER PASS TUGELA TOLL PLAZA PROCEED PASS VAN RENEEN, MONTROSE HARRISMITH, WARDEN, VILLIERS PLAZA PROCEED AND PASS GROOTVLEI PROCEED AND PASS DE HOEK TOLL PLAZA HEIDELBERG TURN LEFT TO VOLSOORUS TAXI RANK. THERE ARE DROP-OFFS PROCEED AND JOIN N3 PROCEED AND TURN LEFT JOIN M2 TURN LEFT TO CITY DEEP. THERE ARE DROP-OFFS PROCEED JOIN HARROW ROAD THROUGH COMMISSIONER STREET PROCEED AND TURN RIGHT JOIN RISSIK STREET PROCEED TURN RIGHT TO (WEST GATE) SELBY, MARTIN STREET. THERE ARE DROP-OFFS PROCEED AND TURN LEFT JOIN MTEMI PILISO STREET PROCEED AND JOIN BREE STREET. THERE ARE DROP-OFFS PROCEED AND TURN LEFT JOIN MTEMI PILISO STREET TURN LEFT JOIN BREE STREET. THERE ARE DROP-OFFS PROCEED AND TURN LEFT JOIN RIGHT TO (WEST GATE) AND TURN LEFT JOIN MTEMI PILISO STREET TURN LEFT JOIN WANDERERS STREET PROCEED AND TURN LEFT TO JOHANNESBURG PARK CITY RANK.

- 12.3 320AIL21007710047059 DEPART FROM RIVERSIDE TO DESTINATION HARDING FROM UMZIMKULU (RIVERSIDE) TAXI RANK PROCEED AND PASS NYANISWENI LOCATION CROSS RAILWAY LINE PROCEED AND PASS SIDIKIDENI LOCATION, PROCEED AND PASS EGITON LOCATION, PROCEED AND PASS SIDIKENI PROCEED AND PASS RAILWAY LINE PROCEED AND PASS SIDIKIDENI LOCATION, PROCEED AND PASS EGITON LOCATION, PROCEED AND PASS RAILWAY LINE PROCEED AND PASS BAWINILE STORE PROCEED AND PASS BHISHOBHI TRIBAL AUTHORITY PROCEED AND PASS XAMA STORE AND CROSS MARHEWINI BRIDGE PROCEED AND PASS NOMARHANJANA LOCATION PROCEED AND PASS MAKANGALA LOCATION, DONTSU MLENZANA PROCEED TURN LEFT TO SINGISI FOREST PRODUCT PASS MPHURHU PLANTATION, NGUNJINI, NJUNGA, SEKELAN NCAMBELE KWAMADLATHU FARM, REDSDALE LOCATION, KWAFILE LOCATION LANGEWAGHT PLANTATION PROCEED TO NGQUMARHENI JUCTION TURN LEFT JOIN 856 PROCEED AND PASS MDLANTSIMBI FOREST AND THEN PASS ENGELE FOREST AND PASS MAGALELA SERVICE STATION TURN RIGHT JOIN N2 PROCEED AND PASS FOREST PLANTATION AND PASS GUY SAWMILL PROCEED AND PASS WEZA JUNCTION PROCEED AND TURN RIGHT JOIN MURCHISON PROCEED AND CROSS STOP STREET, CROSS MUSGRAVE STREET PROCEED AND TURN LEFT JOIN FIELD STREET TO HARDING TAXI RANK AND RETURN ON THE SAME ROUTE.

 NB:THERE ARE PICK UPS AND DROP OFFS ALONG THE WAY.
- 12.4 320AIL22068T10047058 FROM:UMZIMKULU RIVERSIDE TO DESTINATION:PIETERMARITZBURG FROM UMZIMKULU RIVERSIDE TAXI RANK JOIN T8 ROAL PROCEED AND PASS CREIGHTON PROCEED AND JOIN R612 PROCEED AND JOIN R56 PROCEED AND PASS RICHMOND PROCEED AND JOIN ALEXANDER ROAD PROCEED AND TURN LEFT JOIN CHIEF ALBERT LUTHULI STREET TURN RIGHT JOIN LANGALIBALELE STREET TURN LEFT JOIN BOSCHOFF STREET TURN LEFT TO PIETERMARIZBURG TAXI RANK AND RETURN ON THE SAME ROUTE.
- 320AIL2206LS10047060 FROM UMZIMKULU RIVERSIDE TO DESTINATION: DURBAN FROM UMZIMKULU RIVERSIDE TAXI RANK JOIN TB PROCEED PASS CREIGHTON AND JOIN R612 TURN RIGHT PROCEED PASS R612 TURN RIGHT PROCEED PASS IXOPO TURN LEFT JOIN R66 PROCEED PASS RICHMOND PROCEED AND TURN TO UMLAZI ROAD PROCEED AND JOIN N3 AND PASS COMPERDOWN PROCEED AND TURN LEFT TO RICHMOND ROAD DROP-OFF AND PROCEED TURN RIGHT TO CROMPTON ROAD, TURN LEFT TO M13 PROCEED TO JOIN N3 PROCEED TURN RIGHT TO BEREA ROAD AND TURN LEFT JOIN WEST STREET TURN LEFT TO DURBAN THEATRE LANE AND RETURN ON THE SAME ROUTE.

 NB.THERE ARE DROP OFFS ALONG THE WAY.
- 12.6 220AIL3100LL00047052 UMZIMKULU(RIVERSIDE) TO DESTINATION: UMZIMKULU TAXI RANK FROM UMZIMKULU RIVERSIDE TAXI RANK JOIN T8 ROAD PROCEED AND PASS MALENE SAW MILL PROCEED AND CROSS NGWANGWANE BRIDGE PROCEED AND PASS SANYONGWANA HIGH SCHOOL PROCEED AND CROSS UMZIMKULU BRIDGE PROCEED PASS MONDI, CREIGHTON PROCEED TURN RIGHT JOIN T52 PROCEED AND PASS MAHEHLE LOCATION PROCEED AND PASS NCOMANI HIGH SCHOOL PROCEED AND TURN RIGHT TO JOIN R56 AND TURN RIGHT TO UMZIMKULU TAXI RANK AND RETURN ON THE SAME ROUTE.
- 12.7 320AIL3100O500047053 UMZIMKULU (RIVERSIDE) TO DESTINATION:IXOPO FROM UMZIMKULU RIVERS TAXI RANK JOIN T8 ROAD PROCEED AND PASS MALENGE SAW MILL PROCEED AND CROSS NGWANGWANE BRIDGE PROCEED AND PASS SONYONGWANA HIGH SCHOOL PROCEED AND CROSS UMZIMKULU BRIDGE PROCEED AND PASS MONDI PROCEED AND PASS CREIGHTON PROCEED AND PASS MEALIES FACTORY JOIN R612 PROCEED AND PASS TREATED TIMBER PROCEED AND PASS ESKOM PROCEED CLOVER SA PROCEED AND TURN RIGHT JOIN MARGARET ROAD AND TURN LEFT TO IXOPO TAXI RANK AND RETURN ON THE SAME ROUTE.NB:THERE ARE PICK-UPS AND DROP-OFFS ALONG THE WAY.



LGKZNG07-2022-MAY

REGION: ALL

	Province of Kwazulu-Natal		
1)	Application Number: APP0140116	2)	Gazette Number: LGKZNG07-2022-MAY
3)	Applicant: NM ZINCUME ID NO. 6903015679086 Association: UMZIMKULU UNCEDO SERVICE TAXI ASSOCIATION	4)	Applicant Address: PO BOX 374 CRIEGHTON UMZIMKHULU KWA ZULU NATAL
5)	Existing Licence Holder: NOT APPLICABLE ID NO. NOT APPLICABLE	6)	3263 Existing Licence Holder Address: NOT APPLICABLE
7)	Type of application: NEW OPERATING LICENCE	8)	Operating Licence Number: NOTAVAILABLE
9)	Vehicle Type: MINIBUS	10)	1 X 15 (SEATED) + 0 (STANDING)
11)	Region: HARRY GWALA		
12.1	3100LL21009Z10047953 - UMZIMKULU TO KOKSTAD.	,	
	FROM UMZIMKULU TAXI RANK TURN RIGHT JOIN P576 PROCEED AND PARIETVLEI LOCATION PROCEED AND PASS, NGQUMARHENI JUNCTION PR STREET PROCEED TURN RIGHT JOIN DOWER STREET TO KOKSTAD TAX	ROCEED AN	ID TURN RIGHT JOIN F56, PASS WIMPY PROCEED AND JOIN HOPE
12.2	320AIL12059J10047061 - RIVERSIDE TO JOHANNESBURG.		
	PROCEED TURN LEFT JOIN N3 PASS MOOI RIVER PASS TUGELA TOLL PL VILLIERS PLAZA PROCEED AND PASS GROOTVLEI PROCEED AND PASS THERE ARE DROP-OFFS PROCEED AND JOIN N3 PROCEED AND TURN LE JOIN HARROW ROAD THROUGH COMMISSIONER STREET PROCEED AND STREET, TRUMP STREET TURN RIGHT TO (WEST GATE) SELBY, MARTIN PILISO STREET PROCEED AND JOIN BREE STREET. THERE ARE DROP-O DE VILLIERS STREET TURN LEFT JOIN WANDERERS STREET PROCEED	DE HOEK 1 EFT JOIN M D TURN RIG STREET. T DFFS PROC	OLL PLAZA HEIDELBERG TURN LEFT TO VOLSOORUS TAXI RANK. 2 TURN LEFT TO CITY DEEP. THERE ARE DROP-OFFS PROCEED SHIT JOIN RISSIK STREET PROCEED TURN RIGHT JOIN DE VILLIERS HERE ARE DROP-OFFS PROCEED AND TURN LEFT JOIN MTEMI EED TURN LEFT JOIN RISSIK STREET PROCEED TURN RIGHT JOIN
12.3	320AIL21007710047059 - DEPART FROM RIVERSIDE TO DESTINATION HARDING FROM UMZIMKULU (RIVERSIDE) TAXI RANK PROCEED AND PASS NYANISWENI LOCATION CROSS RAILWAY LINE PROCEED AND PASS SIDIKIDENI LOCATION, PROCEED AND PASS EGITON LOCATION, PROCEED AND PASS HISHOBHI TRIBAL AUTHORITY PROCEED AND PASS TAMA STORE AND CROSS MARHEWINI BRIDGE PROCEED AND PASS NOMARHANJANA LOCATION PROCEED AND PASS MAKANGALA LOCATION, DONTSU MLENZANA PROCEED TURN LEFT TO SINGISI FOREST PRODUCT PASS MPHURHU PLANTATION, NGUNJINI, NJUNGA, SEKELAN NCAMBELE KWAMADLATHU FARM, REDSDALE LOCATION, KWAFILE LOCATION LANGEWAGHT PLANTATION PROCEED TO NGQUMARHENI JUCTION TURN LEFT JOIN R56 PROCEED AND PASS MDLANTSIMBI FOREST AND PASS ENGELE FOREST AND PASS MAGALELA SERVICE STATION TURN RIGHT JOIN N2 PROCEED AND PASS FOREST PLANTATION AND PASS GUY SAWMILL PROCEED AND PASS WEZA JUNCTION PROCEED AND TURN RIGHT JOIN MURCHISON PROCEED AND CROSS STOP STREET, CROSS MUSGRAVE STREET PROCEED AND TURN LEFT JOIN FIELD STREET TO HARDING TAXI RANK AND RETURN ON THE SAME ROUTE. NB:THERE ARE PICK UPS AND DROP OFFS ALONG THE WAY.		
12.4	320AIL22068T10047058 - FROM:UMZIMKULU RIVERSIDE TO DESTINATION:PIETERMARITZBURG FROM UMZIMKULU RIVERSIDE TAXI RANK JOIN T8 ROAL PROCEED AND PASS CREIGHTON PROCEED AND JOIN R612 PROCEED AND JOIN R56 PROCEED AND PASS RICHMOND PROCEED AND JOIN ALEXANDER ROAD PROCEED AND TURN LEFT JOIN CHIEF ALBERT LUTHULI STREET TURN RIGHT JOIN LANGALIBALELE STREET TURN LEFT JOIN BOSCHOFF STREET TURN LEFT TO PIETERMARIZBURG TAXI RANK AND RETURN ON THE SAME ROUTE.		
12.5	320AIL2206LS10047060 - FROM UMZIMKULU RIVERSIDE TO DESTINATION: DURBAN FROM UMZIMKULU RIVERSIDE TAXI RANK JOIN 18 PROCEED PASS CREIGHTON AND JOIN R612 TURN RIGHT PROCEED PASS R612 TURN RIGHT PROCEED PASS IXOPO TURN LEFT JOIN R56 PROCEED PASS RICHMOND PROCEED AND TURN TO UMLAZI ROAD PROCEED AND JOIN N3 AND PASS COMPERDOWN PROCEED AND TURN LEFT TO RICHMOND ROAD DROP-OF AND PROCEED TURN RIGHT TO CROMPTON ROAD, TURN LEFT TO M13 PROCEED TO JOIN N3 PROCEED TURN RIGHT TO BEREA ROAD AND TURN LEFT JOIN WEST STREET TURN LEFT TO DURBAN THEATRE LANE AND RETURN ON THE SAME ROUTE. NB.THERE ARE DROP - OFFS ALONG THE WAY.		
12.6	320AIL3100LL00047052 - UMZIMKULU(RIVERSIDE) TO DESTINATION: UMZ PROCEED AND PASS MALENE SAW MILL PROCEED AND CROSS NGWAN PROCEED AND CROSS UMZIMKULU BRIDGE PROCEED PASS MONDI, CRE LOCATION PROCEED AND PASS NCOMANI HIGH SCHOOL PROCEED AND RETURN ON THE SAME ROUTE.	IGWANE BE	RIDGE PROCEED AND PASS SANYONGWANA HIGH SCHOOL ROCEED TURN RIGHT JOIN T52 PROCEED AND PASS MAHEHLE
12.7	320AIL31000500047053 - UMZIMKULU (RIVERSIDE) TO DESTINATION:IXOF MALENGE SAW MILL PROCEED AND CROSS NGWANGWANE BRIDGE PRUMZIMKULU BRIDGE PROCEED AND PASS MONDI PROCEED AND PASS AND PASS TREATED TIMBER PROCEED AND PASS ESKOM PROCEED CL	OCEED ANI CREIGHTOI .OVER SA F) PASS SONYONGWANA HIGH SCHOOL PROCEED AND CROSS N PROCEED AND PASS MEALIES FACTORY JOIN R612 PROCEED ROCEED AND TURN RIGHT JOIN MARGARET ROAD AND TURN LEFT



LGKZNG07-2022-MAY

REGION: ALL

	1 Tovilice of Rwazulu-Natal				
1)	Application Number: APP0140173	2)	Gazette Number: LGKZNG07-2022-MAY		
3)	Applicant: TI MAVUSO ID NO. 6801030481084 Association: IKHWEZI LOCAL AND LONG DISTANCE TA	4)	Applicant Address: PO BOX 1346 PONGOLA 3170		
5)	Existing Licence Holder: MP MAVUSO ID NO. 6409055775081	6)	Existing Licence Holder Address: PO BOX 1346 PONGOLA		
_,	Turns of annihilations DECEASED TRANSFER	•	3170		
7)	Type of application: DECEASED TRANSFER	8)	Operating Licence Number: LGKZN0803000086		
9) 11)	Vehicle Type: MINIBUS Region: ZULULAND	10)	1 X 15 (SEATED) + 0 (STANDING)		
12.1	2100HB2100HB00052390 - PONGOLA TO ONVERWACHT				
	FROM PONGOLA TAXI RANK, TURN LEFT JOIN NAUDE STREET, TURN RI	GHT TO ON	VERWACHT AND RETURN.		
12.2	2100HB2100HB00052391 - PONGOLA TO PONGOLA SUGAR MILL				
	FROM PONGOLA TAXI RANK. TURN LEFT JOIN No. PROCEED AND TURN	RIGHT TO F	PONGOLA SUGAR MILL AND RETURN.		
12.3	2100HB2100HB00052392 - PONGOLA TO KWANGWANASE				
	FROM PONGOLA TAXI RANK, JOIN Nº TO GOLELA CROSSING, TURN LEF TURN LEFT JOIN Nº, PROCEED TO INKONKONI CROSSING (JOZINI TURN PROCEED TO KWASKIIEMELELE CROSS, TURN RIGHT INTO MANGUZI R	OFF), TUR	N LEFT JOINING JOZINI ROAD AND PROCEED TO JOZINI TOWN,		
12.4	2100HB22076I10052393 - PONGOLA TO NONGOMA				
	FROM PONGOLA TAXI RANK, TURN LEFT INTO N2 AND RIGHT INTO R66, PROCEED INTO ULUNDI CITY COMPLEX TAXI RANK AND RETURN.	PROCEED 1	TO MAGUDU TOWN AND PROCEED TO NONGOMA TOWN AND		
12.5	2100HB2100M110052394 - PONGOLA TO VRYHEID				
	FROM PONGOLA TAXI RANK TURN LEFT INTO Nº AND RIGHT TO Rô6, PROCEED TO MAGUDU TOWN AND TURN RIGHT TO Rô0 AND PROCEED TO VRYHEID, Rô9, TURN INTO CHURCH STREET IN VRYHEID, TURN RIGHT INTO CICIL EMME STREET, TURN LEFT INTO UTRECHT STREET AND PROCEED TO VRYHEID TAXI RANK AND RETURN.				
12.6	2100HB2100F510052396 - PONGOLA TO NEWCASTLE	2100HB2100F510052396 - PONGOLA TO NEWCASTLE			
	FROM PONGOLA TAXI RANK, TURN RIGHT INTO №, PROCEED AND TURI PAULPIETTERSBURG, MPEVANE, BLOEDRIVER, TURN RIGHT INTO R34, N11, TURN RIGHT INTO NEWCASTLE TAXI RANK AND RETURN.	N LEFT JOIN PROCEED	N COMMONDALE ROAD, TURN LEFT INTO R33 TO AND TURN LEFT TO UTRECHT, JOIN MADADENI ROAD, PROCEED TO		
12.7	2100HB2100H310052397 - PONGOLA TO PIETERMARITZBURG				
	FROM PONGOLA TAXI RANK, TURN RIGHT INTO N2, PROCEED TO COMM BLOODRIVER, DUNDEE, JOIN R68 AND PROCEED TO N11, TURN LEFT IN PROCEED TO ESTCOURT, MOOIRIVER, HOWICK, PROCEED AND TURN O PIETERMARITZBURG CITY AND PROCEED TO CHURCH STREET AND RE	TO FIRST R OFF TO GRE	OBOTS AND PROCEED, TURN RIGHT INTO R74, TURN LEFT INTO N3		
12.8	2207WK2100HB00052389 - NCONTSHANE TO PONGOLA.				
	FROM NCOTSHANE TAXI RANK B TURN RIGHT TO P343, PROCEED TO OI RIGHT INTO PONGOLA TAXI RANK AND RETURN.	NVERWACH	IT ROAD, AND TURN RIGHT PROCEED TO NAUDE STREET; TURN		
12.9	2100HB11008Z10052399 - PONGOLA TO JOHANNESBURG				
	FROM PONGOLA TAXI RANK, TURN RIGHT INTO №, PROCEED TO PIET R LEANDRA, DEVON, SPRINGS, BENONI, GERMISTON, PROCEED TO M1, TI PROCEED INTO JOHANNESBURG PARK CITY TAXI RANK NO2 AND RETU	URN LÉFT I			
12.10	2100HB21004R10052395 - PONGOLA TO DURBAN				
	FROM PONGOLA TAXI RANK, TURN RIGHT INTO AND ALONG N2, TO GOG THE N2 AT MOUNT EDGECOMBE, JOIN AND PROCEED ALONG N3T, TURN FIRST ROBOTS, PROCEED TO UMGENI ROAD AND TURN RIGHT TO DUR	RIGHT AT	THE FIRST INTERSECTION TO ARGYLE ROAD, TURN RIGHT AT THE		
12.11	2100HB2100HB00052398 - PONGOLA TO PIET RETIEF.				
1					

FROM PONGOLA TAXI RANK, TURN RIGHT INTO №, PROCEED TO PIET RETIEF, TURN LEFT INTO PIET RETIEF TAXI RANK AND RETURN.

12.9

12.11



2100HB11008Z10052399 - PONGOLA TO JOHANNESBURG

2100HB21004R10052395 - PONGOLA TO DURBAN

2100HB2100HB00052398 - PONGOLA TO PIET RETIEF

GAZETTE

LGKZNG07-2022-MAY

REGION: ALL

1)	Application Number: APP0140174	2)	Gazette Number: LGKZNG07-2022-MAY		
3)	Applicant: TI MAVUSO	4)	Applicant Address:		
	ID NO. 6801030481084 Association: IKHWEZI LOCAL AND LONG DISTANCE TA		PO BOX 1346 PONGOLA		
			3710		
5)	Existing Licence Holder: MP MAVUSO ID NO. 6409055775081	6)	Existing Licence Holder Address: PO BOX 1346		
	15 NO. 0403030773001		PONGOLA		
			3170		
7)	Type of application: DECEASED TRANSFER	8)	Operating Licence Number: LGKZN0803000633		
9)	Vehicle Type: MINIBUS	10)	1 X 15 (SEATED) + 0 (STANDING)		
11)	Region: ZULULAND				
12.1	2100HB2100HB00052390 - PONGOLA TO ONVERWACHT				
	FROM PONGOLA TAXI RANK, TURN LEFT JOIN NAUDE STREET, TURN RIGI	HT TO ON	VERWACHT AND RETURN.		
12.2	2100HB2100HB00052391 - PONGOLA TO PONGOLA SUGAR MILL				
	FROM PONGOLA TAXI RANK, TURN LEFT JOIN N2, PROCEED AND TURN RI	GHT TO F	PONGOLA SUGAR MILL AND RETURN.		
12.3	2100HB2100HB00052392 - PONGOLA TO KWANGWANASE				
	FROM PONGOLA TAXI RANK, JOIN N2 TO GOLELA CROSSING, TURN LEFT	PROCEE	TO GOLELA BOARDER POST AND RETURN TO THE CROSSING,		
	TURN LEFT JOIN N2, PROCEED TO INKONKONI CROSSING (JOZINI TURN OFF), TURN LEFT JOINING JOZINI ROAD AND PROCEED TO JOZINI TOV PROCEED TO KWASKIIEMELELE CROSS, TURN RIGHT INTO MANGUZI ROAD AND PROCEED INTO KWANGANASE TAXI RANK AND RETURN.				
12.4	2100HB22076I10052393 - PONGOLA TO NONGOMA				
	FROM PONGOLA TAXI RANK, TURN LEFT INTO Nº AND RIGHT INTO R66, PROCEED TO MAGUDU TOWN AND PROCEED TO NONGOMA TOWN AND				
	PROCEED INTO ULUNDI CITY COMPLEX TAXI RANK AND RETURN.				
12.5	2100HB2100M110052394 - PONGOLA TO VRYHEID				
FROM PONGOLA TAXI RANK TURN LEFT INTO № AND RIGHT TO R66, PROCEED TO MAGUDU TOWN AND TURN RIGHT TO VRYHEID, R69, TURN INTO CHURCH STREET IN VRYHEID, TURN RIGHT INTO CICIL EMME STREET, TURN LEFT INTO UTF					
	TO VRYHEID TAXI RANK AND RETURN.	TO OIOIL I	LIMINE STREET, TORN EET TINTO STREET AND TROSEED		
12.6	2100HB2100F510052396 - PONGOLA TO NEWCASTLE				
FROM PONGOLA TAXI RANK, TURN RIGHT INTO N2, PROCEED AND TURN LEFT JOIN COMMONDALE ROAD, TURN LEFT INTO R33 TO					
	PAULPIETTERSBURG, MPEVANE, BLOEDRIVER, TURN RIGHT INTO R34, PI N11, TURN RIGHT INTO NEWCASTLE TAXI RANK AND RETURN.	ROCEED	AND TURN LEFT TO UTRECHT, JOIN MADADENI ROAD, PROCEED TO		
12.7	2100HB2100H310052397 - PONGOLA TO PIETERMARITZBURG				
	FROM PONGOLA TAXI RANK, TURN RIGHT INTO 12, PROCEED TO COMMONDALE, TURN LEFT INTO R33, TO PAULPIETTERSBURG, VRYHEID,				
	BLOODRIVER, DUNDEE, JOIN R68 AND PROCEED TO N11, TURN LEFT INTO FIRST ROBOTS AND PROCEED, TURN RIGHT INTO R74, TURN LEFT INTO N3, PROCEED TO ESTCOURT, MOOIRIVER, HOWICK, PROCEED AND TURN OFF TO GREYTOWN ROAD, TURN RIGHT TO THE FIRST ROBOTS INTO				
	PIETERMARITZBURG CITY AND PROCEED TO CHURCH STREET AND RETU	JRN.			
12.8	2207WK2100HB00052389 - NCONTSHANE TO PONGOLA.				
	FROM NCOTSHANE TAXI RANK B TURN RIGHT TO P343, PROCEED TO ONV	/ERWACH	IT ROAD, AND TURN RIGHT PROCEED TO NAUDE STREET; TURN		
-	THE STATE OF THE PARTY OF THE PARTY.				

FROM PONGOLA TAXI RANK, TURN RIGHT INTO N2, PROCEED TO PIET RETIEF, ERMELO, JOIN N17, PROCEED TO BETHAL, TRICHARDT, KINROSS, LEANDRA, DEVON, SPRINGS, BENONI, GERMISTON, PROCEED TO M1, TURN LEFT INTO RISSIK STREET , TURN RIGHT INTO DEVILARS STREET AND PROCEED INTO JOHANNESBURG PARK CITY TAXI RANK NO2 AND RETURN

FROM PONGOLA TAXI RANK, TURN RIGHT INTO AND ALONG Nº, TO GOGELA, PROCEED TO HLUHLUWE , MTUBATUBA, EMPANGENI ON Nº, LEAVING THE Nº AT MOUNT EDGECOMBE, JOIN AND PROCEED ALONG Nº7, TURN RIGHT AT THE FIRST INTERSECTION TO ARGYLE ROAD, TURN RIGHT AT THE FIRST ROBOTS, PROCEED TO UMGENI ROAD AND TURN RIGHT TO DURBAN TAXI RANK AND RETURN.

FROM PONGOLA TAXI RANK, TURN RIGHT INTO N2, PROCEED TO PIET RETIEF, TURN LEFT INTO PIET RETIEF TAXI RANK AND RETURN.



LGKZNG07-2022-MAY REGION: ALL

1)	Application Number: APP0140175	2)	Gazette Number: LGKZNG07-2022-MAY	
3)	Applicant: TI MAVUSO ID NO. 6801030481084 Association: IKHWEZI LOCAL AND LONG DISTANCE TA	4)	Applicant Address: PO BOX 1346 PONGOLA 3170	
5)	Existing Licence Holder: MP MAVUSO ID NO. 6409055775081	6)	Existing Licence Holder Address: PO BOX 1346 PONGOLA	
			3170	
7)	Type of application: DECEASED TRANSFER	8)	Operating Licence Number: LGKZN0803001552	
9)	Vehicle Type: MINIBUS	10)	1 X 15 (SEATED) + 0 (STANDING)	
11)	Region: ZULULAND			
12.1	2100HB2100HB00052390 - PONGOLA TO ONVERWACHT			
	FROM PONGOLA TAXI RANK, TURN LEFT JOIN NAUDE STREET, TURN RI	IGHT TO ON	VERWACHT AND RETURN.	
12.2 2100HB2100HB00052391 - PONGOLA TO PONGOLA SUGAR MILL				
	FROM PONGOLA TAXI RANK, TURN LEFT JOIN N2, PROCEED AND TURN	RIGHT TO F	PONGOLA SUGAR MILL AND RETURN.	
12.3 2100HB2100HB00052392 - PONGOLA TO KWANGWANASE				
	FROM PONGOLA TAXI RANK, JOIN Nº TO GOLELA CROSSING, TURN LEFTURN LEFT JOIN Nº, PROCEED TO INKONKONI CROSSING (JOZINI TURN PROCEED TO KWASKIIEMELELE CROSS, TURN RIGHT INTO MANGUZI R	OFF), TUR	N LEFT JOINING JOZINI ROAD AND PROCEED TO JOZINI TOWN,	
12.4	2100HB22076I10052393 - PONGOLA TO NONGOMA			
	FROM PONGOLA TAXI RANK, TURN LEFT INTO N2 AND RIGHT INTO R66, PROCEED INTO ULUNDI CITY COMPLEX TAXI RANK AND RETURN.	PROCEED 1	TO MAGUDU TOWN AND PROCEED TO NONGOMA TOWN AND	
12.5	2100HB2100M110052394 - PONGOLA TO VRYHEID			
	FROM PONGOLA TAXI RANK TURN LEFT INTO N2 AND RIGHT TO R66, PR VRYHEID, R69, TURN INTO CHURCH STREET IN VRYHEID, TURN RIGHT I TO VRYHEID TAXI RANK AND RETURN.			
12.6	2100HB2100F510052396 - PONGOLA TO NEWCASTLE			
	FROM PONGOLA TAXI RANK, TURN RIGHT INTO N2, PROCEED AND TURI PAULPIETTERSBURG, MPEVANE, BLOEDRIVER, TURN RIGHT INTO R34, N11, TURN RIGHT INTO NEWCASTLE TAXI RANK AND RETURN.			
12.7	2207WK2100HB00052389 - NCONTSHANE TO PONGOLA.			
	FROM NCOTSHANE TAXI RANK B TURN RIGHT TO P343, PROCEED TO O RIGHT INTO PONGOLA TAXI RANK AND RETURN.	NVERWACH	IT ROAD, AND TURN RIGHT PROCEED TO NAUDE STREET; TURN	
12.8	2100HB2100HB00052398 - PONGOLA TO PIET RETIEF.			
	FROM PONGOLA TAXI RANK, TURN RIGHT INTO N2, PROCEED TO PIET F	RETIEF, TUF	N LEFT INTO PIET RETIEF TAXI RANK AND RETURN.	
12.9	KZPRERC2796981 - PONGOLA TO NTUMBANE (KWAMASHAYA TAXI RANI FROM PONGOLA TAXI RANK, TURN RIGHT INTO Nº AND PROCEED TO M KWALLUBISI PICK UP AND DROP PASSENGERS, PROCEED WITH Nº TO G ITSHELEJUBA PICK UP AND DROP PASSENGERS CONTINUE WITH Nº, LE PASSENGERS, CONTINUE WITH D1867 TO KHIPHUNYAWO PICK UP AND PASSENGERS, PROCEED AND TURN RIGHT TO KWAMASHAYA TAXI RAN ROUTE AND PICKING AND DROPPING PASSENGERS ALONG THE ROUTI	ADANYINI F ODLWAYO I EAVE N2 AN DROP PAS NK DROP AN	PICK UP AND DROP PASSENGERS, PROCEED WITH NY TO D TURN LEFT TO D1867 TO BELGRADE PICK UP AND DROP SENGERS, LEAVE D1867 AND TURN LEFT TO D1869 PICK AND DROP	

3)



GAZETTE

LGKZNG07-2022-MAY

REGION: ALL

Application Number: APP0140196

Applicant: ☐ STEVEN TAXIS (PTY) LTD ID NO. 2014/006766/07
Association: NOT AVAILABLE

Existing Licence Holder: NOT APPLICABLE **ID NO.** NOT APPLICABLE 5)

Type of application: NEW OPERATING LICENCE

Vehicle Type: MIDIBUS

11) Region: AMAJUBA

Gazette Number: LGKZNG07-2022-MAY 2)

Applicant Address: H37 MANZANA MAIN ROAD OSIZWENI 4)

Existing Licence Holder Address: NOT APPLICABLE 6)

Operating Licence Number: NOTAVAILABLE 8)

1 X 21 (SEATED) + 0 (STANDING) 10)

KZPRERC2867149 - FROM H37 MAIN ROAD – OSIZWENI, NEWCASTLE TO PRE-ARRANGED PICK-UP POINTS WITHIN THE PROVINCE OF KWAZULU NATAL DIRECT AND RETURN. 12.1



LGKZNG07-2022-MAY

REGION: ALL

Application Number: APP0140197

Applicant: ☐ STEVEN TAXI (PTY) LTD ID NO. 2014/006766/07
Association: NOT AVAILABLE 3)

Existing Licence Holder: NOT APPLICABLE **ID NO.** NOT APPLICABLE 5)

Type of application: NEW OPERATING LICENCE

Vehicle Type: BUS

11) Region: AMAJUBA

Gazette Number: LGKZNG07-2022-MAY 2)

Applicant Address: H37 MANZANA MAIN ROAD OSIZWENI 4)

Existing Licence Holder Address: NOT APPLICABLE 6)

Operating Licence Number: NOTAVAILABLE 8)

1 X 36+ (SEATED) + 0 (STANDING) 10)

KZPRERC2867149 - FROM H37 MAIN ROAD – OSIZWENI, NEWCASTLE TO PRE-ARRANGED PICK-UP POINTS WITHIN THE PROVINCE OF KWAZULU NATAL DIRECT AND RETURN. 12.1



LGKZNG07-2022-MAY

REGION: ALL

Application Number: APP0140198

Applicant: ☐ 3TL TRADING ENTERPRISE(PTY)LTD ID NO. 2012/107790/07
Association: NOT AVAILABLE 3)

Existing Licence Holder: NOT APPLICABLE **ID NO.** NOT APPLICABLE 5)

Type of application: NEW OPERATING LICENCE

Vehicle Type: BUS

11) Region: AMAJUBA

Gazette Number: LGKZNG07-2022-MAY 2)

Applicant Address: P.O BOX 60668 INGQAYIZIVELE 4)

Existing Licence Holder Address: NOT APPLICABLE 6)

Operating Licence Number: NOTAVAILABLE 8)

1 X 36+ (SEATED) + 0 (STANDING) 10)

KZPRERC2867345 - FROM F1291 MADADENI NEWCASTLE TO PRE-ARRANGED PICK-UP POINTS WITHIN THE PROVINCE OF KWAZULU NATAL DIRECT AND RETURN. 12.1



LGKZNG07-2022-MAY

REGION: ALL

Application Number: APP0140200

Applicant:

MUNA TRADING (PTY)LTD ID NO. 2015/169048/07

Association: NOT AVAILABLE 3)

Existing Licence Holder: NOT APPLICABLE **ID NO.** NOT APPLICABLE 5)

Type of application: NEW OPERATING LICENCE

Vehicle Type: MIDIBUS

11) Region: AMAJUBA

Gazette Number: LGKZNG07-2022-MAY 2)

Applicant Address: P.O BOX 51460 OSIZWENI 4)

Existing Licence Holder Address: NOT APPLICABLE 6)

Operating Licence Number: NOTAVAILABLE 8)

1 X 21 (SEATED) + 0 (STANDING) 10)

KZPRERC2867296 - FROM 53 DICKS HALT – OSIZWENI, NEWCASTLE TO PRE-ARRANGED PICK-UP POINTS WITHIN THE PROVINCE OF KWAZULU NATAL DIRECT AND RETURN. 12.1



LGKZNG07-2022-MAY

REGION: ALL

Application Number: APP0140201

Applicant:

MUNA TRADING (PTY)LTD ID NO. 2015/169048/07

Association: NOT AVAILABLE 3)

Existing Licence Holder: NOT APPLICABLE **ID NO.** NOT APPLICABLE 5)

Type of application: NEW OPERATING LICENCE

Vehicle Type: BUS

11) Region: AMAJUBA

Gazette Number: LGKZNG07-2022-MAY 2)

Applicant Address: P.O BOX 51460 OSIZWENI 4)

Existing Licence Holder Address: NOT APPLICABLE 6)

Operating Licence Number: NOTAVAILABLE 8)

1 X 36+ (SEATED) + 0 (STANDING) 10)

KZPRERC2867296 - FROM 53 DICKS HALT – OSIZWENI, NEWCASTLE TO PRE-ARRANGED PICK-UP POINTS WITHIN THE PROVINCE OF KWAZULU NATAL DIRECT AND RETURN. 12.1



LGKZNG07-2022-MAY

REGION: ALL

Application Number: APP0140218

3) Applicant: AK NKOSI

ID NO. 4912010471086
Association: MADADENI TAXI OWNERS ASSOCIATION

Existing Licence Holder: NOT APPLICABLE 5) ID NO. NOT APPLICABLE

Type of application: NEW OPERATING LICENCE

Vehicle Type: MINIBUS

Region: AMAJUBA 11)

Gazette Number: LGKZNG07-2022-MAY 2)

Applicant Address: 4) **NEWCASTLE**

Existing Licence Holder Address: 6) NOT APPLICABLE

8) Operating Licence Number: NOTAVAILABLE

1 X 15 (SEATED) + 0 (STANDING) 10)

12.1 2100F52202BQ00057662 - NEWCASTLE TO NORMANDEEN

> FROM NEWCASTLE TAXI RANK EXIT WITH TERMINUS STREET TURN LEFT WITH SUTHERLAND STREET TURN RIGHT WITH SCOTT STREET TO LENNOXTON WITH ROAD P39 TO NORMANDIEN PICK AND DROP RETURNING USING SAME ROUTE.

2202BQ2100F500057632 - NEWCASTLE TAXI RANK TO NEWCASTLE TOWNLANDS
FROM TAXI RANK INTO TERMINUS STREET TURN LEFT AT VOORTREKKER STREET TURN LEFT INTO KIRKLAND STREET, TURN LEFT INTO ALLEN
STREET, PROCEED STRAIGHT TURN RIGHT AT DRAKENSBURG DRIVE PROCEED STRAIGHT, VIA MONTE VISTA, TURN LEFT INTO AQUAMARINE DRIVE,
TURN RIGHT INTO AMETHYST ROAD PROCEED STRAIGHT TURN RIGHT AT DRAKENSBURG DRIVE, TURN LEFT INTO VICTORIA ROAD PROCEED
STRAIGHT VIA AMAJUBA LODGE, CHECKERS SHOPPING CENTRE, TURN RIGHT AT ROBOT INTO ALLEN STREET PICK AND DROP TO AND FROM. RETURN WITH SAME ROUTE TO NEWCASTLE TAXI RANK.

12.3 2202BQ2202BQ00057642 - NEWCASTLE TO DANNHAUSER

FROM NEWCASTLE TAXI RANK ENTER TERMINUS STREET, TURN LEFT AT VOORTREKKER STREET TURN LEFT KIRKLAND STREET, TURN RIGHT INTO ALLEN STREET PROCEED STRAIGHT TO ARBOR PARK SUBURB, TURN RIGHT INTO N1 ROAD PROCEED STRAIGHT TO BALLENGICH TURN LEFT INTO R621 ROAD TO SKOBARIN SETTLEMENT PROCEED STRAIGHT TURN RIGHT ENTER DANNHAUSER TOWN TURN LEFT TO DANNHAUSER APPROVED TAXI RANK, RETURN WITH SAME ROUTE TO NEWCASTLE.

2202BR2100F500057612 - MADADENI (LIBRARY) TO NEWCASTLE
FROM MADADENI LIBRARY AND COMMUNITY HALL, TURN LEFT INTO BEER WHOLESALE, TURN RIGHT AT ROBOT, AND PROCEED TO AMAJUBA
COLLEGE, MAGISTRATE OFFICE. OR FROM MADADENI LIBRARY, TURN RIGHT TO ROAD INTERSECTION BETWEEN SECTION2 AND 3, TURN LEFT TO
KWASBALI TAVERN (BETWEENZ AND 3), TURN LEFT METHODIST CHURCH, PROCEED TO SECTION 1 CLINIC, KHUZANI SHOPPING CENTRE, PROCEED
STRAIGHT TO BP GARAGE, AMAJUBA DISTRICT MUNICIPALITY OFFICE, IKHWEZI SECTION/POLICE STATION, TURN RIGHT AT ROBOT, TURN RIGHT TO
INGAGANE ROAD INTERSECTION. TURN RIGHT AT THE ROBOT CROSSING INGAGANE RIVER TO MATUKUSA NEW TOWNSHIP AT KEYWAY MOTORS
(MATUKUSA) ROBOT PROCEED STRAIGHT TO RAILWAY STATION KARBOCHEM. TURN LEFT ENTER ROAD M1 AND RIGHT INTO ALLEN STREET TO
NEWCASTLE INTO ARBOR PARK TOWN HOUSES, PROCEED ON ALLEN STREET ENTER NEWCASTLE. TURN LEFT AT KIRKLAND STREET, TURN RIGHT A VOORTREKKER STREET PROCEED ACROSS TERMINUS STREET ENTER APPROVED NEWCASTLE TAXI RANK. RETURN WITH THE SAME ROUTE TO MADADENI TOWNSHIP

12.5 2202BR2100F500057613 - MADADENI (HIGH SCHOOL) TO NEWCASTLE

2202BR2100F500057613 - MADADENI (HIGH SCHOOL.) TO NEWCASTLE
FROM MADADENI HIGH SCHOOL, TURN RIGHT AT EMATSHENI AMHLOPHE TO ENYOKENI SECTION3, TURN LEFT VODACOM CONTAINERS TO
BHEKUKUPHIWA RESTAURANT, LEFT AT EHASHINI STOP TO ST JOHN CHURCH, TURN RIGHT TOWARDS SHOPRITE CENTRE, RIGHT AT CLINIC NØ, TO
KWASBALI TAVERN, TURN LEFT AT METHODIST CHURCH, TO CLINIC NOI AT SECTION 1 TO SECTION1, TURN LEFT AT BY GARAGE, TO AMAJUBA
MUNICIPALITY OFFICE, INTO IKHWEZI SECTION, TO MADADENI POLICE STATION, TURN RIGHT AT ROBOT, RIGHT AT INAGARANE INTERSECTION ROBOT
ENTER ROAD 0483 FROM UTRECHT, OSIZWENI TO NEWCASTLE, TURN RIGHT AT KEYWAY MOTORS TO EMABHODI, PROTECTION SERVICE TURN
ENTER RIGHT ALLEN STREET AT KEYWAY MOTORS PROCEED STRAIGHT, INTO RAILWAY STATION, KARBOCHEM OFF-RAMP TURN LEFT ENTER 11,
TURN RIGHT AT ALLEN STREET TO NEWCASTLE, PROCEED ON ALLEN STREET, TURN LEFT AT KIRKLAND STREET, TURN RIGHT AT OORTTREKKER
STREET, PROCEED ACROSS TERMINUS STREET ENTER APPROVED NEWCASTLE TAXI RANK. RETURN WITH SAME ROUTE TO MADADENI TOWNSHIP

STARTING POINT SAME AS ABOVE BUT AT KEYWAY MOTORS PROCEED STRAIGHT, TO RAILWAY STATION, TO KARBOCHEM OFF-RAMP, TURN LEFT ENTER N11, TURN RIGHT AT ALLEN STREET TO NEWCASTLE, PROCEED STRAIGHT INTO ARBOR PARK SUBURBS PROCEED ALONG TERMINUS STREET ENTER NEWCASTLE APPROVED TAXI RANK. RETURN SAME ROUTE TO MADADENI TOWNSHIP.

2202BR2100F500057615 - MADADENI TO NEWCASTLE (TEXTILE INDUSTRY)

2202BR2100F500057615 - MADADENI TO NEWCASTLE (TEXTILE INDUSTRY)
FROM ZENZELE SHOPPING CENTRE, TURN RIGHT AT MADADENI HOSPITAL, TURN LEFT AT THOKOZA SHOPPING CENTRE, TURN RIGHT AT SCHOOL
FOR DEAF, TURN LEFT CLINIC NO5, SECTIONS, VIA NTOBEKO L. P. SCHOOL, TURN LEFT OR RIGHT AMAJUBA COLLEGE, VIA MAGISTRATE OFFICE, VIA
POLICE STATION, TURN RIGHT TO INGAGANE INTERSECTION, TURN RIGHT AT THE ROBOT CROSSING INGAGANE RIVER, VIA MATUKUSA NEW
TOWNSHIP. AT KEWAY MOTORS (MATUKUSA) ROBOT TURN RIGHT AT INTERSECTION BETWEENS AND 2 TOWARDS BEER WHOLESALE, TURN LEFT AT
ROBOT, PROCEED. TURN LEFT AT CLINIC3 SECTION 3 VIA KWASIBALI TAVERN, TURN LEFT AT METHODIST, VIA SECTION, VIA AMAJUBA DISTRICT
OFFICE, VIA KHUZANI SHOPPING CENTER, LEFT AT BP GARAGE, VIA MAGISTRATE VIA AMAJUBA DISTRICT, VIA IKHWEZI SECTION, TURN RIGHT AT
MADADENI POLICE STATION ROBOT, PROCEED STRAIGHT TURN RIGHT INTO PASS ROAD TO MATUKUSA NEW SETTLEMENT (PICK AND DROP)
PROCEED STRAIGHT, TURN AT KEWAY MOTORS INTO ASIPHEPHE ROAD PROCEED STRAIGHT ENTER ALBERT WESSELS DRIVE TO NEWCASTLE
TEXTILE INDUSTRIES OFFLOAD AND LOAD ALL AROUND TEXTILE INDUSTRIES OR RETURN WITH SAME ROUTE TO MADADENI APPROVED TAXI RANK.
PROCEED TURN LEFT AT CLINIC3 SECTION 3 VIA KWASBALI TAVERN, LEFT AT METHODIST, VIA SECTIONI, VIA AMAJUBA DISTRICT OFFICE, VIA
KHUZANI SHOPPING CENTER, LEFT AT BP GARAGE VIA MAGISTRATES OFFICE VIA AMAJUBA DISTRICT VIA IKHWEZI SECTION, RIGHT AT MADADENI
POLICE STATION ROBOT, PROCEED TO NEWCASTLE OR RETURN WITH SAME ROUTE TO APPROVED CHECKERS TAXI RANK.

12.7

2202BR2100F500057617 - MADADENI (KWANYEMBE) TO NEWCASTLE EN RETURN WITH SAME ROUTE TO APPROVED CHECKERS TAXI RANK.

2202BR2100F500057617 - MADADENI (KWANYEMBE) TO NEWCASTLE
FROM N SECTION TAXI RANK KWANYEMBE, TURN RIGHT ENTER P SECTION ENTER ROAD FROM PI STOP, VIA POST BOX, TURN LEFT AT STAFFORD
CLINIC OR RIGHT. TURN RIGHT ENTER L SECTION STRAIGHT TURN LEFT ON ROAD BETWEEN SECTIONS AND SECTION 6 TO MADADENI BREWERY VIA
VIRGINIA SUPERMARKET, VIA MADADENI LIGHT INDUSTRIES, VIA BINDA HARDWARE MOYOMUHLE TAXI RANK AND COMMUNITY CENTRE. AT ROBOT
TURN RIGHT ENTER MAIN ROAD P483 FROM NEWCASTLE TO OSIZWENI, BUFFALO FLATS AND UTRECHT TO NEWCASTLE AT INGAGANE ROBOT
CROSS-OVER INGAGANE RIVER TURN LEFT AT KEYWAY MOTORS ROBOT INTO ASIPHEPHE ROAD ENTER ALBERT WESSELS ROAD. VIA LIGHT AND
TEXTILE INDUSTRIES EMABHODINI TO NEWCASTLE VIA PROTECTION SERVICE TURN RIGHT ALLEN STREET PROCEED TURN LEFT AT KIRKLAND
STREET, TURN RIGHT AT VOORTREKKER STREET PROCEED ACROSS TERMINUS STREET, ENTER APPROVED NEWCASTLE TAXI RANK. RETURN WITH
SAME ROUTE TO MADADAENI TOWNSHIP. SAME ROUTE TO MADADAENI TOWNSHIP



LGKZNG07-2022-MAY

REGION: ALL

2202BR2100F500057624 - MADADENI TO NEWCASTLE

FROM P1 SECTION 7(P) PROCEED STRAIGHT TO KWAMAKHULUKHULU SUPERMARKET. TURN LEFT AT THE CORNER PROCEED STRAIGHT. TURN FROM P1 SECTION 7(P) PROCEED STRAIGHT TO KWAMAKHULUKHULU SUPERMARKET, TURN LEFT AT THE CORNER PROCEED STRAIGHT, TURN RIGHT ENGULUBENI OR KUSAKUSA ENTER M-SECTION 7, VIA EYAKHO SHOPPING COMPLEX PROCEED STRAIGHT VIA EKHAMDUZE STORE, TURN LEFT AT LOKOTHWAYO BRICK & TILE SUPPLY, TURN RIGHT AT EKHAMDUZELIQUOR STORE ENTER L SECTION PROCEED, STRAIGHT TURN RIGHT, AT INTERSECTION, ENTER ROAD BETWEEN SECTION 7 (LO AND SECTION 6, TURN LEFT PROCEED STRAIGHT, VIA AMAZULU HIGH SCHOOL, TURN LEFT AT EYETHU MOTORS SPARES. PROCEED STRAIGHT ON ROAD BETWEEN MADADENI HOSPITAL AND SECTION6, TURN LEFT AT ZENZELE SHOPPING CENTRE ENTER ROAD BETWEEN SECTION 5 MADADENI HOSPITAL, PROCEED STRAIGHT TURN RIGHT ENTER ROAD SECTION 5 AND OPEN VELD, VIA CRIPPLE CENTRE, VIA CIRCUIT OFFICE, VIA AMAJUBA TECHNOLOGY CENTRE PROCEED STRAIGHT TURN RIGHT ENTER ROAD SECTION 5 AND OPEN VELD, VIA MAGISTRATES OFFICE, VIA MADADENI POLICE STATION PROCEED STRAIGHT ACROSS ROBOT, TURN RIGHT ON 883 ROAD, TO NEWCASTLE, VIA MATUKUSA NEW SETTLEMENT, TURN RIGHT KEYWAY ROBOT ENTER ASIPHEPHE ROAD PROCEED STRAIGHT ENTER ALBERT WESSELS DRIVE, VIA EMBHODINI PROCEED STRAIGHT GRANGE, PROCEED STRAIGHT ACROSS 4 WAY STOP TURN RIGHT AT ROBOT INTO FARADAY STREET, VIA KADBRO VEHICLE TESTING ENTER HARDWICK STREET, TURN OR PROCEED STRAIGHT, VIA VLAM CRESCENT TURN RIGHT AT HARDWICK STREET TROCEED STRAIGHT, TURN LEFT ALLEN STREET PROCEED STRAIGHT TERMINUS ENTER APPROVED NEWCASTLE TAXI RANK. RETURN SAME ROUTE TO P1 SECTION? RANK. RETURN SAME ROUTE TO P1 SECTION7.

RANK. RETURN SAME ROUTE TO P1 SECTION7.

2202BR2202BS00057622 - MADADENI TO OSIZWENI
FROM MADADENI TO OSIZWENI TOWNSHIP FROM MAGISTRATE OFFICE, MADADENI TOWNSHIP, TURN LEFT ENTER ROAD BETWEEN SECTION2 AND
MUNICIPALITY OFFICES. TURN RIGHT AT BP GARAGE PROCEED STRAIGHT VIA IMBONGOLWENI CHURCH, VIA KHUZANI SHOPPING CENTRE VIA
METHODIST CHURCH. SECTIONS 1 PROCEED STRAIGHT AT FOUR WAY STOP ON ROAD BETWEEN RIVERSIDE HOUSES AND SECTIONS TURN RIGHT
AT KWAMABOYA. VIA EHASHINI STOP. VIA ST HOHN CHURCH, TURN RIGHT AT CHECKERS SHOPPING CENTER VIA CLINIC SECTIONS, TURN LEFT AT
CLINIC, AND PROCEED VIA MADADENI LIBRARY, VIA BEER WHOLESALE DEPORT, VIA MAZIBUYE TESTING STATION. PROCEED STRAIGHT, AT ZENZELE
SHOPPING CENTER, TURN RIGHT AND TURN LEFT VIA MADADENI HOSPITAL ROAD BETWEEN SECTIONS AND MADADENI HOSPITAL, TURN LEFT AT
AMAZULU HIGH SCHOOL, TURN RIGHT AT ROAD INTERSECTION (ROAD BETWEEN SECTIONS AND MADADENI HOSPITAL, TURN LEFT AT
TURN RIGHT AT MADADENI BREWERY VIA MOYOMUHLE TAXI RANK, TURN LEFT AT THE ROBOT ENTER ROAD TO OSIZWENI AND UTRECHT VIA NINE
MILE STOP, VIA BLAAUBOSCH AREA, TURN RIGHT AT EMPANGENI, TURN LEFT AT THE ROBOT ENTER ROAD TO OSIZWENI AND UTRECHT VIA NINE
MILE STOP, VIA BLAAUBOSCH AREA, TURN RIGHT AT EMPANGENI, TURN LEFT AT KWAMASHU STOP. TURN LEFT AT MPHAZIMA RESTAURANT AND
CHUBIMFUNDO S. P. SCHOOL AND VIA XOLANI HIGH SCHOOL. TURN RIGHT AT KWAMASHU STOP. TURN LEFT AT MPHAZIMA RESTAURANT AND
HLANGANANI SHOPPING CENTRE, PROCEED STRAIGHT, TURN RIGHT AT ROAD INTERSECTION VIA OSIZWENI BUSINESS ARE, VIA POST OFFICE
(OSIZWENI) AND S.A.P.S. STATION, TURN LEFT PROCEED STRAIGHT TO TOP TANK, TURN LEFT KWAMBHOKO (SAND SUPPLY DEPORT) VIA LONG
HOMES HOUSING, TURN RIGHT AT MATSHEKETSHENI SECTION, VIA KWA BOS SHOPPING CENTRE, AND MASKOPHASINI, TURN LEFT AT DEPOT. ON
THE THIRD ROAD FROM KHUZANI SHOPPING CENTRE, TURN RIGHT VIA KWAMAKHANYA SHOPPING CENTER, TURN RIGHT AT KWA VILAKAZI CORNER
HOUSE, VIA 5 STAR CENTRE AND FIRE STATION OSIZWENI, AND TURN RIGHT TO MADADENI TOWNSHIP.



LGKZNG07-2022-MAY

REGION: ALL

Application Number: APP0140220

3) Applicant: AK NKOSI

ID NO. 4912010471086
Association: MADADENI TAXI OWNERS ASSOCIATION

Existing Licence Holder: NOT APPLICABLE 5) ID NO. NOT APPLICABLE

Type of application: NEW OPERATING LICENCE

Vehicle Type: MINIBUS

Region: AMAJUBA 11)

Gazette Number: LGKZNG07-2022-MAY 2)

Applicant Address: 4) **NEWCASTLE**

Existing Licence Holder Address: 6) NOT APPLICABLE

8) Operating Licence Number: NOTAVAILABLE

1 X 15 (SEATED) + 0 (STANDING) 10)

12.1 2100F52202BQ00057623 - NEWCASTLE TO NEWCASTLE (IMPONDO/BAHLOKAZI)

FROM NEWCASTLE APPROVED TAXI RANK, TURN RIGHT AT TERMINUS STREET, TURN LEFT AT GURTHERLAND STREET, TURN RIGHT AT SCOTTS STREET, VIA PICK N PAY SHOPPING CENTRE, PROCEED STRAIGHT VIA CAPRICORNA HOTEL, ENTER BOUNDARY STREET, I THE RIGHT AT SCOTTS STREET, VIA PICK N PAY SHOPPING CENTRE, PROCEED STRAIGHT VIA CAPRICORNA HOTEL, ENTER BOUNDARY STREET AT LENOXTON TOWNSHIP, PROCEED VIA CALTEX GARAGE (PETROL), VIA RICHVIEW CIVIC HALL, VIA BABS SCRAP YARD, VIA NCANDU COMBINED SCHOOL, TURN LEFT AT CHEMSFORD ROAD, VIA FARMERS ASSOCIATION AUCTION SALE, TURN RIGHT TO ROAD 1502 TO EKUSENI YOUTH DEVELOPMENT CENTRE, ENTER CHEMPSFORD ROAD, PROCEED STRAIGHT. AT CHEMPSFORD DAM, TURN RIGHT INTO ROAD 1502 TO EXLUSENI YOUTH DEVELOPMENT CENTRE, ENTER SAME ROAD R621 FROM HAIGH SCHOOL VIA CHEMSFORD WATER WORKS. RETURN WITH THE SAME ROUTE FROM GIJIMA SCHOOL 1521, TURN RIGHT AT CHELMSFORD DAM. RETURN WITH THE SAME ROUTE TO NEWCASTLE APPROVED TAXI RANK.

12.2 2100F52202BQ00057662 - NEWCASTLE TO NORMANDEEN

> FROM NEWCASTLE TAXI RANK EXIT WITH TERMINUS STREET TURN LEFT WITH SUTHERLAND STREET TURN RIGHT WITH SCOTT STREET TO LENNOXTON WITH ROAD P39 TO NORMANDIEN PICK AND DROP RETURNING USING SAME ROUTE.

2202BQ2100F500057632 - NEWCASTLE TAXI RANK TO NEWCASTLE TOWNLANDS 12.3

2202802100F3022 - NEWGASTLE TAXI RANK TO NEWGASTLE TOWNCHANDS
FROM TAXI RANK INTO TERMINUS STREET TURN LEFT AT VOORTREKKER STREET TURN LEFT INTO KIRKLAND STREET, TURN LEFT INTO ALLEN
STREET, PROCEED STRAIGHT TURN RIGHT AT DRAKENSBURG DRIVE PROCEED STRAIGHT, VIA MONTE VISTA, TURN LEFT INTO AQUAMARINE DF
TURN RIGHT INTO AMETHYST ROAD PROCEED STRAIGHT TURN RIGHT AT DRAKENSBURG DRIVE, TURN LEFT INTO VICTORIA ROAD PROCEED STRAIGHT VIA AMAJUBA LODGE, CHECKERS SHOPPING CENTRE, TURN RIGHT AT ROBOT INTO ALLEN STREET PICK AND DROP TO AND FROM. RETURN WITH SAME ROUTE TO NEWCASTLE TAXI RANK.

12.4 2202BQ2202BQ00057642 - NEWCASTLE TO DANNHAUSER

2202B02202B000097842 - NEWOASTLE TO DANNINAUSER
FROM NEWCASTLE TAXI RANK ENTER TERMINUS STREET, TURN LEFT AT VOORTREKKER STREET TURN LEFT KIRKLAND STREET, TURN RIGHT INTO
ALLEN STREET PROCEED STRAIGHT TO ARBOR PARK SUBURB, TURN RIGHT INTO N11 ROAD PROCEED STRAIGHT TO BALLENGICH TURN LEFT INTO
R621 ROAD TO SKOBARIN SETTLEMENT PROCEED STRAIGHT TURN RIGHT ENTER DANNHAUSER TOWN TURN LEFT TO DANNHAUSER APPROVED TAXI RANK, RETURN WITH SAME ROUTE TO NEWCASTLE

12.5

2202BR2100F500057612 - MADADENI (LIBRARY) TO NEWCASTLE

2202BR2100F500057612 - MADADENI (LIBRARY) TO NEWCASTLE

FROM MADADENI LIBRARY AND COMMUNITY HALL, TURN LEFT INTO BEER WHOLESALE, TURN RIGHT AT ROBOT, AND PROCEED TO AMAJUBA

COLLEGE, MAGISTRATE OFFICE. OR FROM MADADENI LIBRARY, TURN RIGHT TO ROAD INTERSECTION BETWEEN SECTION2 AND 3, TURN LEFT TO

KWASBALI TAVERN (BETWEEN2 AND 3), TURN LEFT METHODIST CHURCH, PROCEED TO SECTION 1 CLINIC, KHUZANI SHOPPING CENTRE, PROCEED

STRAIGHT TO BP GARAGE, AMAJUBA DISTRICT MUNICIPALITY OFFICE, IKHWEZI SECTION/POLICE STATION, TURN RIGHT AT ROBOT, TURN RIGHT TO

INGAGANE ROAD INTERSECTION. TURN RIGHT AT THE ROBOT CROSSING INGAGANE RIVER TO MATUKUSA NEW TOWNSHIP AT KEYWAY MOTORS

(MATUKUSA) ROBOT PROCEED STRAIGHT TO RAILWAY STATION KARBOCHEM. TURN LEFT ENTER ROAD M1 AND RIGHT INTO ALLEN STREET TO

NEWCASTLE INTO ARBOR PARK TOWN HOUSES, PROCEED ON ALLEN STREET ENTER NEWCASTLE. TURN LEFT AT KIRKLAND STREET, TURN RIGHT A'

VOORTREKKER STREET PROCEED ACROSS TERMINUS STREET ENTER APPROVED NEWCASTLE TAXI RANK. RETURN WITH THE SAME ROUTE TO

MADADDEN! MADADENI TOWNSHIP

12.6

2202BR2100F500057613 - MADADENI (HIGH SCHOOL) TO NEWCASTLE
FROM MADADENI HIGH SCHOOL, TURN RIGHT AT EMATSHENI AMHLOPHE TO ENYOKENI SECTION3, TURN LEFT VODACOM CONTAINERS TO
BHEKUKUPHIWA RESTAURANT, LEFT AT EHASHINI STOP TO ST JOHN CHURCH, TURN RIGHT TOWARDS SHOPRITE CENTRE, RIGHT AT CLINIC NØ, TO
KWASBALI TAVERN, TURN LEFT AT METHODIST CHURCH, TO CLINIC NOI AT SECTION 1 TO SECTION1, TURN LEFT AT BY GARAGE, TO AMAJUBA
MUNICIPALITY OFFICE, INTO IKHWEZI SECTION, TO MADADENI POLICE STATION, TURN RIGHT AT ROBOT, RIGHT AT INGAGANE INTERSECTION ROBOT
ENTER ROAD 0483 FROM UTRECHT, OSIZWENI TO NEWCASTLE, TURN RIGHT AT KEYWAY MOTORS TO EMABHODI, PROTECTION SERVICE TURN
ENTER RIGHT ALLEN STREET AT KEYWAY MOTORS PROCEED STRAIGHT, INTO RAILWAY STATION, KARBOCHEM OFF-RAMP TURN LEFT ENTER N,
TURN RIGHT AT ALLEN STREET TO NEWCASTLE, PROCEED ON ALLEN STREET, TURN LEFT AT KIRKLAND STREET, TURN RIGHT AT VOORTREKKER
STREET, PROCEED ACROSS TERMINUS STREET ENTER APPROVED NEWCASTLE TAXI RANK. RETURN WITH SAME ROUTE TO MADADENI TOWNSHIP

SALTEMALE, NOTE

STARTING POINT SAME AS ABOVE BUT AT KEYWAY MOTORS PROCEED STRAIGHT, TO RAILWAY STATION, TO KARBOCHEM OFF-RAMP, TURN LEFT
ENTER N11, TURN RIGHT AT ALLEN STREET TO NEWCASTLE, PROCEED STRAIGHT INTO ARBOR PARK SUBURBS PROCEED ALONG TERMINUS STREET
ENTER NEWCASTLE APPROVED TAXI RANK. RETURN SAME ROUTE TO MADADENI TOWNSHIP.

12.7

ENTER NEWCASTLE APPROVED TAXI RANK. RETURN SAME ROUTE TO MADADENI TOWNSHIP.

2202BR2100F500057615 - MADADENI TO NEWCASTLE (TEXTILE INDUSTRY)
FROM ZENZELE SHOPPING CENTRE, TURN RIGHT AT MADADENI HOSPITAL, TURN LEFT AT THOKOZA SHOPPING CENTRE, TURN RIGHT AT SCHOOL
FOR DEAF, TURN LEFT CLINIC NO.5, SECTION5, VIA NTOBEKO L. P. SCHOOL, TURN LEFT OR RIGHT AMAJUBA COLLEGE, VIA MAGISTRATE OFFICE, VIA
POLICE STATION, TURN RIGHT TO INGAGANE INTERSECTION, TURN RIGHT AT THE ROBOT CROSSING INGAGANE RIVER, VIA MATUKUSA NEW
TOWNSHIP, AT KEWAY MOTORS (MATUKUSA) ROBOT TURN RIGHT AT INTERSECTION BETWEEN AND 2 TOWARDS BEER WHOLESALE, TURN LEFT AT
ROBOT, PROCEED. TURN LEFT AT CLINIC3 SECTION 3 VIA KWASIBALI TAVERN, TURN LEFT AT METHODIST, VIA SECTION I, VIA AMAJUBA DISTRICT
OFFICE, VIA KHUZANI SHOPPING CENTER, LEFT AT BP GARAGE, VIA MAGISTRATE VIA AMAJUBA DISTRICT, VIA IKHWEZI SECTION, TURN RIGHT AT
MADADENI POLICE STATION ROBOT, PROCEED STRAIGHT TURN RIGHT INTO 783 ROAD TO MATUKUSA NEW SETTLEMENT (PICK AND DROP)
PROCEED STRAIGHT, TURN AT KEWAY MOTORS INTO ASIPHEPHE ROAD PROCEED STRAIGHT ENTER ALBERT WESSELS DRIVE TO NEWCASTLE
TEXTILE INDUSTRIES OFFLOAD AND LOAD ALL AROUND TEXTILE INDUSTRIES OFFLOEN MEND APPROVED TAXI RANK.
PROCEED TURN LEFT AT CLINIC3 SECTION 3 VIA KWASBALI TAVERN, LEFT AT METHODIST, VIA SECTION, VIA AMAJUBA DISTRICT OFFICE, VIA
KHUZANI SHOPPING CENTER, LEFT AT BP GARAGE VIA MAGISTRATES OFFICE VIA AMAJUBA DISTRICT VIA IKHWEZI SECTION, RIGHT AT MADADENI
POLICE STATION ROBOT, PROCEED TO NEWCASTLE OR RETURN WITH SAME ROUTE TO APPROVED CHECKERS TAXI RANK. POLICE STATION ROBOT, PROCEED TO NEWCASTLE OR RETURN WITH SAME ROUTE TO APPROVED CHECKERS TAXI RANK

2202BR2100F500057617 - MADADENI (KWANYEMBE) TO NEWCASTLE FROM N SECTION TAXI RANK KWANYEMBE, TURN RIGHT ENTER P SECTION ENTER ROAD FROM PI STOP, VIA POST BOX, TURN LEFT AT STAFFORD FROM N SECTION TAXI RANK KWANYEMBE, TURN RIGHT ENTER P SECTION ENTER ROAD FROM PI STOP, VIA POST BOX, TURN LEFT AT STAFFORD CLINIC OR RIGHT. TURN RIGHT ENTER M SECTION. TURN RIGHT AT ROAD INTERSECTION VIA DEDANGIFUNDE HIGH SCHOOL, TURN LEFT MUZIKAYISE JUNIOR PRIMARY, TURN RIGHT ENTER L SECTION STRAIGHT TURN LEFT ON ROAD BETWEEN SECTION? AND SECTION 6 TO MADADENI BREWERY VIA VIRGINIA SUPERMARKET, VIA MADADENI LIGHT INDUSTRIES, VIA BINDA HARDWARE MOYOMUHLE TAXI RANK AND COMMUNITY CENTRE. AT ROBOT TURN RIGHT ENTER MAIN ROAD P483 FROM NEWCASTLE TO OSIZWENI, BUFFALO FLATS AND UTRECHT TO NEWCASTLE AT INGAGANE ROBOT CROSS-OVER INGAGANE RIVER TURN LEFT AT KEYWAY MOTORS ROBOT INTO ASIPHEPHE ROAD ENTER ALBERT WESSELS ROAD. VIA LIGHT AND TEXTILE INDUSTRIES EMABHODINI TO NEWCASTLE VIA PROTECTION SERVICE TURN RIGHT ALLEN STREET PROCEED TURN LEFT AT KIRKLAND STREET, TURN RIGHT AT VOORTREKKER STREET PROCEED ACROSS TERMINUS STREET, ENTER APPROVED NEWCASTLE TAXI RANK. RETURN WITH SAME ROUTE TO MADADAENI TOWNSHIP.



LGKZNG07-2022-MAY

REGION: ALL

2202BR2100F500057624 - MADADENI TO NEWCASTLE

FROM P1 SECTION 7(P) PROCEED STRAIGHT TO KWAMAKHULUKHULU SUPERMARKET. TURN LEFT AT THE CORNER PROCEED STRAIGHT. TURN FROM P1 SECTION 7(P) PROCEED STRAIGHT TO KWAMAKHULUKHULU SUPERMARKET, TURN LEFT AT THE CORNER PROCEED STRAIGHT, TURN RIGHT ENGULUBENI OR KUSAKUSA ENTER M-SECTION 7, VIA EYAKHO SHOPPING COMPLEX PROCEED STRAIGHT VIA EKHAMDUZE STORE, TURN LEFT AT LOKOTHWAYO BRICK & TILE SUPPLY, TURN RIGHT AT EKHAMDUZELIQUOR STORE ENTER L SECTION PROCEED, STRAIGHT TURN RIGHT, AT INTERSECTION, ENTER ROAD BETWEEN SECTION 7 (LO AND SECTION 6, TURN LEFT PROCEED STRAIGHT, VIA AMAZULU HIGH SCHOOL, TURN LEFT AT EYETHU MOTORS SPARES. PROCEED STRAIGHT ON ROAD BETWEEN MADADENI HOSPITAL AND SECTION6, TURN LEFT AT ZENZELE SHOPPING CENTRE ENTER ROAD BETWEEN SECTION 5 MADADENI HOSPITAL, PROCEED STRAIGHT TURN RIGHT ENTER ROAD SECTION 5 AND OPEN VELD, VIA CRIPPLE CENTRE, VIA CIRCUIT OFFICE, VIA AMAJUBA TECHNOLOGY CENTRE PROCEED STRAIGHT TURN RIGHT ENTER ROAD SECTION 5 AND OPEN VELD, VIA MAGISTRATES OFFICE, VIA MADADENI POLICE STATION PROCEED STRAIGHT ACROSS ROBOT, TURN RIGHT ON 883 ROAD, TO NEWCASTLE, VIA MATUKUSA NEW SETTLEMENT, TURN RIGHT KEYWAY ROBOT ENTER ASIPHEPHE ROAD PROCEED STRAIGHT ENTER ALBERT WESSELS DRIVE, VIA EMBHODINI PROCEED STRAIGHT GRANGE, PROCEED STRAIGHT ACROSS 4 WAY STOP TURN RIGHT AT ROBOT INTO FARADAY STREET, VIA KADBRO VEHICLE TESTING ENTER HARDWICK STREET, TURN OR PROCEED STRAIGHT, VIA VLAM CRESCENT TURN RIGHT AT HARDWICK STREET TROCEED STRAIGHT, TURN LEFT ALLEN STREET PROCEED STRAIGHT TERMINUS ENTER APPROVED NEWCASTLE TAXI RANK. RETURN SAME ROUTE TO P1 SECTION? RANK. RETURN SAME ROUTE TO P1 SECTION7.

RANK. RETURN SAME ROUTE TO P1 SECTION7.

2202BR2202BS00057622 - MADADENI TO OSIZWENI
FROM MADADENI TO OSIZWENI TOWNSHIP FROM MAGISTRATE OFFICE, MADADENI TOWNSHIP, TURN LEFT ENTER ROAD BETWEEN SECTION2 AND
MUNICIPALITY OFFICES. TURN RIGHT AT BP GARAGE PROCEED STRAIGHT VIA IMBONGOLWENI CHURCH, VIA KHUZANI SHOPPING CENTRE VIA
METHODIST CHURCH. SECTIONS 1 PROCEED STRAIGHT AT FOUR WAY STOP ON ROAD BETWEEN RIVERSIDE HOUSES AND SECTIONS TURN RIGHT
AT KWAMABOYA. VIA EHASHINI STOP. VIA ST HOHN CHURCH, TURN RIGHT AT CHECKERS SHOPPING CENTER VIA CLINIC SECTIONS, TURN LEFT AT
CLINIC, AND PROCEED VIA MADADENI LIBRARY, VIA BEER WHOLESALE DEPORT, VIA MAZIBUYE TESTING STATION. PROCEED STRAIGHT, AT ZENZELE
SHOPPING CENTER, TURN RIGHT AND TURN LEFT VIA MADADENI HOSPITAL ROAD BETWEEN SECTIONS AND MADADENI HOSPITAL, TURN LEFT AT
AMAZULU HIGH SCHOOL, TURN RIGHT AT ROAD INTERSECTION (ROAD BETWEEN SECTIONS AND MADADENI HOSPITAL, TURN LEFT AT
TURN RIGHT AT MADADENI BREWERY VIA MOYOMUHLE TAXI RANK, TURN LEFT AT THE ROBOT ENTER ROAD TO OSIZWENI AND UTRECHT VIA NINE
MILE STOP, VIA BLAAUBOSCH AREA, TURN RIGHT AT EMPANGENI, TURN LEFT AT THE ROBOT ENTER ROAD TO OSIZWENI AND UTRECHT VIA NINE
MILE STOP, VIA BLAAUBOSCH AREA, TURN RIGHT AT EMPANGENI, TURN LEFT AT KWAMASHU STOP. TURN LEFT AT MPHAZIMA RESTAURANT AND
CHUBIMFUNDO S. P. SCHOOL AND VIA XOLANI HIGH SCHOOL. TURN RIGHT AT KWAMASHU STOP. TURN LEFT AT MPHAZIMA RESTAURANT AND
HLANGANANI SHOPPING CENTRE, PROCEED STRAIGHT, TURN RIGHT AT ROAD INTERSECTION VIA OSIZWENI BUSINESS ARE, VIA POST OFFICE
(OSIZWENI) AND S.A.P.S. STATION, TURN LEFT PROCEED STRAIGHT TO TOP TANK, TURN LEFT KWAMBHOKO (SAND SUPPLY DEPORT) VIA LONG
HOMES HOUSING, TURN RIGHT AT MATSHEKETSHENI SECTION, VIA KWA BOS SHOPPING CENTRE, AND MASKOPHASINI, TURN LEFT AT DEPOT. ON
THE THIRD ROAD FROM KHUZANI SHOPPING CENTRE, TURN RIGHT VIA KWAMAKHANYA SHOPPING CENTER, TURN RIGHT AT KWA VILAKAZI CORNER
HOUSE, VIA 5 STAR CENTRE AND FIRE STATION OSIZWENI, AND TURN RIGHT TO MADADENI TOWNSHIP.



LGKZNG07-2022-MAY

REGION: ALL

Application Number: APP0140224

3) Applicant: J LUTHULI

ID NO. 8803075750082 Association: OSIZWENI TAXI ASSOCIATION

Existing Licence Holder: J.S ZULU 5)

ID NO. 5704255501084

Gazette Number: LGKZNG07-2022-MAY 2)

4) **Applicant Address:** OSIZWENI 2952

Existing Licence Holder Address: 6)

P.O. BOX 76105 OSIZWENI KWAZULU-NATAL

Type of application: NORMAL TRANSFER Operating Licence Number: LGKZN0103001040 8)

> 1 X 13 (SEATED) + 0 (STANDING) 10)

Vehicle Type: MINIBUS 9)

Region: AMAJUBA 11)

7)

12.1 2100F52100F500047716 - OSIZWENI TO NEWCASTLE

(A) OSIZWENI TAXI ASSOCIATION ROUTES TO NEWCASTLE STARTING POINTS

(A) SOLETION O OSIZWENI (BOB'S SHOPPING COMPLEX).

(A) TURN LEFT TO KHUZANI SHOPPING COMPLEX ON THE INTERSECTIONTURN LEFT TO MSOMI, PROCEED AND TURN RIGHT TO MAKHANYA

(A) TURN LEFT TO KHUZANI SHOPPING COMPLEX ON THE INTERSECTIONTURN LEFT TO MSOMI, PROCEED AND TURN RIGHT TO MAKHANYA ROAD, PROCEED TILL INTERSECTION AND TURN RIGHT FIVE STAR SHOPPINGCENTRE, TURN LEFT TO XOLANI HIGH SCHOOL ROAD, PROCEED TILLINTERSECTION AND TURN RIGHT TO EMPOMPINI CENTRE THEN TURNLEFT TO (R34) NEWCASTLE ROAD.

(B) TURN RIGHT TO LONG HOMES AREA, PROCEED AND TURN LEFT TO TOPRANK, PROCEED UNTIL VALLEY CAFE INTERSECTION AND TURN RIGHTTO POLICE STATION ROAD AND ON THE INTERSECTION TURN LEFT TO WARD SIX, ZAMAZAMA, PROCEED TILL MAKHASANA INTERSECTION AND TURN RIGHT, PROCEED AND TURN LEFT TO EMPOMPINI, TURN LEFT TO(R34) NEWCASTLE ROAD.

(C) PROCEED AND TURN LEFT TO EMPOMPINI, TURN LEFT TOTOP RANK, PROCEED TILL VALLEY CAFE INTERSECTION, PROCEEDTILL EGAGASINI GENERAL DEALER, PHUMLA MQASHI GENERAL DEALER, MAKHASANA GENERAL DEALER PROCEED AND TURN LEFT TO EMPOMPINIAREA AND TIERN LEFT TO REPAYING FOR TO SEAL TO EMPOMPINIAREA AND TIERN LEFT TO REPAYING FOR TO SEAL TO

AND TURN LEFT TO (R34)NEWCASTLE ROAD

(A) PROCEED FROM MATHUKUSA INTERSECTION WITH (R34) NEWCASTLEROAD TILL N11 (NATIONAL ROAD)TURN TO LEFT TO N11 THEN TURNRIGHT TO LADYSMITH ROAD, ALLEN STREET AND TURN LEFT TOKIRKLAND STREET TURN RIGHT TO VOORTREKKER AND TO TONEWCASTLE TERMINUS AND

(B) PROCEED FROM MATHUKUSA INTERSECTION WITH (R34) NEWCASTLEROAD TILL INTERSECTION TURN RIGHT TO N11 (NATIONAL ROAD)
ANDPROCEED TILL THE LEFT OFF-RAMP TO ALBERT WESSEL DRIVE ANDPROCEED TO THE THIRD INTERSECTION AND TURN RIGHT TOLADYSMITH ROAD, ALLEN STREET AND TURN LEFT TO EITHERMURCHISON OR KIRKLAND STREET TURN RIGHT TO VOORTREKKER ROADTO NEWCASTLE TERMINUS AND RETURN ALONG THE RESERVE ROUTE TOOSIZWENI. CONDITIONS: NO PICKING UP OR DROPPING OFF ON THE N34 AND N11

2100F52100F600047718 - OSIZWENI TO KWAMDAKANE

FROM TOP RANK TO MOVE BETWEEN OSIZWENI AND LEKKERWATER AREA TILL YOU CROSS THE BRIDGE OF NTENDEKA RIVER. CONTINUE AND MOVI BETWEEN MAFAHLAWANE AND (2) OR INVERNESS AREA. PROCEED TILL SKRAAM AREA NEAR RAMLAN STORE AND PROCEED TILL YOU CROSS MBABANE RIVER NEAR SPOOKMILL FARM AND PROCEED TILL SPRINGBOKLAAGTE, PROCEED TILL BLACKBANK PRIMARY SCHOOL, FAIRBREEZE PRIMARY SCHOOL AND KILKEEL PRIMARY SCHOOL, PROCEED TILL ANNIEVALE AREA TILL MDAKANE TERMINUS AND BACK TO OSIZWENI.

12.3 2202BS2202BR00151426 - OSIZWENI TO MADADENI

FROM SECTION C OSIZWENI (BOB?S SHOPPING COMPLEX) TURN LEFT TO KHUZANI SHOPPING COMPLEX ON THE INTERSECTIONB TURN LEFT TO MSOMI PROCEED AND TURN RIGHT TO KWA? MAKHANYA ROAD PROCEED AND TURN RIGHT TO FIVES STAR SHOPPING CENTRE TURN LEFT TO MSOMI PROCEED AND TURN RIGHT TO FIVES STAR SHOPPING CENTRE TURN LEFT XOLANI HIGH SCHOOL, PROCEED TILL INTERSECTIO AND TURN RIGHT TO EMPOMPINI CENTRE THEN TURN LEFT TO 784 ROAD TO NEWCASTLE PROCEED STRAIGHT TO SEVENTIEN, THEKU NINE MILES AND PROCEED TILL ON THE INTERSECTION TURN RIGHT TO MADADENI INDUSTERIAL AREA ROAD PROCEED TILL INDUSTRIAL AREA SECTION AND PROCEED BILL SECTIONS AND SECTIONS AND SECTIONS AND SECTION TO THE INTERSECTION TURN RIGHT TO MADADENI INDUSTERIAL AREA ROAD PROCEED TILL SECTIONS AND TURN LEFT TO SECTIONS BOUNDARY ROAD BETWEEN SECTIONS AND INTERSECTION TURN RIGHT AND PROCEED TILL MADADENI HOSPITAL AND ZENZELE SHOPPING COMPLEX ON THE INTERSECTION TURN RIGHT AND PROCEED TILL INTERSECTION TURN RIGHT AND PROCEED TILL MADADENI HOSPITAL AND ZENZELE SHOPPING COMPLEX ON THE INTERSECTION TURN RIGHT AND PROCEED TILL INTERSECTION AND TURN LEFT TO MADADENI SHOPPING CHECKERS AREA AND PROCEED TILL CLINIC INTERSECTION AND TURN LEFT TO MAGISTRATE ROAD AND PROCEED TILL MAGISTRATE AREA AND RETURN TO OSIZWENI

(B). ON MADADENI ISNOUSTRIAL AREA INTERSECTION TURN LEFT TO MADADENI BOUNDARY ROAD AND PROCEED TILL MADADENI HOSPITAL INTERSECTION AND TURN RIGHT TO MADADENI HOSPITAL AND PROCEED TILL ZENZELE COMPLEX INTERSECTION AND PROCEED TILL INTERSECTION AND TURN LEFT TO MADADENI SHOPPING COMPLEX INTERSECTION AND TURN LEFT TO MAGISTRATE AREA AND RETURN TO OSIZWENI

(C). AT THEKU INTERSECTION TURN RIGHT TO BIAAWBOSCH AREA AND PROCEED TILL ZENZELE COMPLEX INTERSECTION AND TURN LEFT TO MAGISTRATE AREA AND RETURN TO OSIZWENI.

(C). AT THEKU INTERSECTION TURN RIGHT TO BIAAWBOSCH AREA AND PROCEED BETWEEN BLAAWBOSCH AND SECTION? AND TURN RIGHT TO BOUNDARY ROAD PROCEED TILL SECTION AND TURN LEFT TO CABLOWED RETURN TO OSIZWENI.

(C). AT THEKU INTERSECTION TURN RIGHT TO BIAAWBOSCH AREA AND

RETURN TO OSIZWENI

12.4 2202BS2202BS00151427 - OSIZWENI TO KWA MHLABA

> FROM OSIZWENI SHOPPING COMPLEX (SCORE AND SHOPRITE STORE) TURN LEFT TO POLICE STATION AND PROCEED TILL VALLEY CAFÉ INTERSECTION AND TUN TO TOP RANK AND PROCEED AND TURN RIGHT AND MOVE BETWEEN LONGHOMES TO OSIZWENI HIGH SCHOOL PROCEED BETWEEN SECTION E AND D PROCEED VIA CJB SHOPPING COMPLEX PROCEED AND TURN RIGHT TO FULATHELA AREA PROCEED VIA INVERNESS PRIMARY SCHOOL, PROCEED BETWEEN FULATHELA VIA KWA? MHLABA ROAD AND PROCEED TILL KWA? MHLABA AREA AND RETURN TO OSIZWENI.

12.5 2202BS2202BQ00151424 - OSIZWENI TO UTRECHT

NEWCASTLE TERMINUS TO SURBURBS (MAKHISHINI).

FROM TERMINUS TURN LEFT TO VOORTREKKER ROAD AND TURN LEFT TO KIRKLAND STREET AND PROCEED TILL INTERSECTION AND TURN LEFT TO ALLEN STREET PROCEED TILL DRAKENSBERG ROAD INTERSECTION AND LEFT TO DRAKENSBERG ROAD PROCEED AND TURN LEFT TO TUGELA DRIVE AND TURN RIGHT TO VON ECK STREET, TURN LEFT TO AQUAMARINE STREET AND TURN RIGHT TO AMETHYS AND TURN RIGHT TO DRAKENSBURG ROAD ON THE INTERSECTION TURN TO VICTORIA ROAD PROCEED TILL HARDWICK STREET INTERSECTION A DO TURN RIGHT TO MURCHISION ROAD ON THE SECOND INTERSECTION TURN RIGHT TO VOORTREKKER STREET PROCEED TILL NEWCASTLE TERMINUS AND RETURN. B). ON DRAKENSBERG INTERSECTION TURN RIGHT TO DRAKENSBERG ROAD AND PROCEED BETWEEN BARRY HERTZOG PARK AND MAJUBA PARK PROCEED TILL NCANDU PARK AND MOVE UNTIL THE END OD DRAKENSBERG ROAD AND RETURN TO TERMINUS.



LGKZNG07-2022-MAY

REGION: ALL

2100F51205LC10151428 - NEWCASTLE TO BENONI

FROM TERMINUS TURN LEFT TO VOORTREKKER STREET AND TURN LEFT TO KIRKLAND STREET AND PROCEED TILL INTERSECTION AND TURN LEFT TO ALLEN STREET, PROCEED TILL OFF- RAMP TO VOLKSRUST AND JOIN M1 NATIONAL ROAD PROCEED TILL LANGSNEK STREET IN VOLKSRUST, PROCEED TILL JOUBERT STREET AND TURN LEFT TO DAN PIENAAR STREET AND TURN RIGHT TO R23 TO STANDERTON PROCEED TILL BOTHA STREET IN STANDERTON, PROCEED TILL HANDER STREET AND PROCEED TILL LOMBARD STREET AND TURN LEFT TO R23 TO HEILDBERG TURN TO STREET AND TURN LEFT TO BOUMANN STREET AND PROCEED TILL LOMBARD STREET AND TURN LEFT TO \$3 TO HEILDBERG TURN TO KOC STREET AND TURN LEFT TO BOUMANN STREET AND TURN LEFT TO 629 TO LEANDRA. PROCEED AND TURN LEFT TO 670 TO MY AND TURN LEFT TO 70 TO R29 TO SPRINGS AND TURN LEFT TO EXPENDED AND TURN RIGHT TO TAX!? RANK FROM THERE TURN RIGHT TO FIRST STREET AND TURN RIGHT TO SECOND STREET AND TURN LEFT TO HAVENUE. PROCEED TILL \$9 AND PROCEED TILL \$1 TO BENONI AND TURN RIGHT TO PAUL KRUGER AND TURN LEFT TO MAIN REFER ROAD AND TURN LEFT TO WILSTAKERD AVENUE TURN LEFT TO HARPUREVA STREE AND TURN RIGHT TO BENONI RANK NEAR THE STATION FROM BENONI TURN RIGHT TO LITON ROAD AND TURN RIGHT TO LIVERPOOL ROAD AND TURN LEFT TO LANCHESTER ROAD, TURN RIGHT TO BINNINGHAM ROAD AND TURN RIGHT TO LINCOLN STREET TURN LEFT TO COMMISSIONER STREET, TURN LEFT VAN DYK, TURN RIGHT TO BARRY MARIAS ROAD AND TURN RIGHT TO \$23 TO HEILDBERG PROCEED TILL 763 TO FRANKFORD PROCEED AND TURN RIGHT TO R34 TO REWCASTLE ON INTERSECTION TURN RIGHT TO ALLEN STREET TURN RIGHT TO KIRKLAND ROAD AND TURN RIGHT TO TO KIRKLAND ROAD AND TURN RIGHT TO TO KIRKLAND ROAD AND TURN RIGHT TO SATO TURN RIGHT TO R34 TO REWCASTLE ON INTERSECTION TURN RIGHT TO ALLEN STREET TURN RIGHT TO KIRKLAND ROAD AND TURN RIGHT TO VOORTREKKER STREET AND TURB RIGHT TO NEWCASTLE TERMINUS. VOORTREKKER STREET AND TURB RIGHT TO NEWCASTLE TERMINUS.

12.7 2100F52207J510189161 - NEWCASTLE TO VRYHEID

> FROM SIZWE TAXI RANK IN NEWCASTLE JOIN VOORTREKKER STREET LEFT INTO MURCHISON STREET RIGHT INTO ALLEN STREET CONTINUE ALONG LADYSMITH ROAD, LEFT INTO R23 RIGHT INTO UTRECHT ROAD RIGHT INTO R34 LEFT AT BLOOD RIVER TO R34 INTO VRYHEID CONTINUE ALONG KERK STREET TO THE STATION TAXI RANK IN VRYHEID AND RETURN OVER THE SAME ROUTE. TIME TABLE : AS AND WHEN REQUIRED

TARIFF: AS PER AGREEMENT
RESTRICTION: BETWEEN NEWCASTLE AND VRYHEID NO PERSONS WILL BE PICKED UP AND ALSO BETWEEN VRYHEID AND NEWCASTLE.

2202BQ11001710189156 - NEWCASTLE TO BENONI

LONG DISTANCE NEWCASTLE TO BENONI AND BACK STARTING POINT

STARTING POINT NEWCASTLE TERMINUS FROM TERMINUS TURN LEFT TO VOORTREKKER STREET AND TURN LEFT TO KIRKLAND STREET AND TURN LEFT TO ALLEN STREET. PROCEED TILL OFF-RAMP AND TURN LEFT TO MI (NATIONAL ROAD) TO VOLKSRUST (NO PICKING UP OR DROPPING OFF IN VOLKRUST). FROM N11 PROCEED TILL LANGSNEK STREET, VOLKSRUST. PROCEED TILL JOUBERT STREET AND TURN LEFT TO DAN PIENAAR STREET AND TURN RIGHT TO R23 TO STANDERTON (NO PICKING UP OR DROPPING OFF IN STANDERTON). PROCEED TILL BOTHA STREET, STANDERTON. AND TURN RIGHT TO R23 TO STANDERTON (NO PICKING UP OR DROPPING OFF IN STANDERTON). PROCEED TILL BOTHA STREET, STANDERTON. PROCEED TILL HANDEL STREET AND PROCEED TILL HANDEL STREET AND PROCEED TILL HANDEL STREET AND TURN LEFT TO R23 TO HEIDELBERG (NO PICKING UP OR DROPPING OFF IN HEIDELBERG), R42 PAST NIGEL, R51 TO SPRINGS, PROCEED AND TURN LEFT TO N17 AND TURN LEFT TO R29 TO SPRINGS AND TURN LEFT TO BENDEL OR ROAD, PROCEED TILL SECOND AVENUE TURN RIGHT TO SPRINGS TAXI RANK (DROP OFF ON FORWARD JOURNEY ONLY), FROM THERE TURN RIGHT TO FIRST STREET AND TURN RIGHT TO SECOND STREET AND TURN LEFT TO FOURTH AVENUE AND PROCEED TILL R51 TO BENONI AND TURN RIGHT TO PAUL KRUGER AND TURN LEFT TO MAIN REEF ROAD AND TURN LEFT TO WILSTEARD AVENUE AND TURN LEFT TO HARPUR EVE STREET AND TURN RIGHT TO BENONI STATION TAXI RANK TURN TO LUTON ROAD AND TURN RIGHT TO LUTON ROAD AND TURN RIGHT TO LITOON ROAD AND TURN RIGHT TO LITOON ROAD TURN RIGHT TO LITOON ROAD TURN RIGHT TO LITOON ROAD TURN RIGHT TO BIRNINGHAM ROAD TURN RIGHT TO MICCOLN STREET TURN LEFT TO COMMISSIONER STREET AND TURN LEFT TO VAN DYK ROAD. TURN RIGHT TO BIRNINGHAM ROAD TURN RIGHT TO 123 TO HEIDELBERG, RETURN VIA SAME ROADS AS FORWARD JOURNEY VIA HEIDELBERG, STANDERTON, VOLKSRUST.



LGKZNG07-2022-MAY

REGION: ALL

Application Number: APP0140225

Applicant: NS NGEMA ID NO. 8912185644083 Association: NOT AVAILABLE 3)

Existing Licence Holder: NOT APPLICABLE **ID NO.** NOT APPLICABLE 5)

Type of application: NEW OPERATING LICENCE

Vehicle Type: METERED TAXI

11) Region: ZULULAND

Gazette Number: LGKZNG07-2022-MAY 2)

Applicant Address: PO BOX 2648 ULUNDI 4)

Existing Licence Holder Address: NOT APPLICABLE 6)

Operating Licence Number: NOTAVAILABLE 8)

1 X 0-8 (SEATED) + 0 (STANDING) 10)

12.1 KZPRERC2867100 - FROM B NORTH 191 NDABANKILU STREET AT ULUNDI TO DIFFERENT DESTINATIONS WITHIN 50KM RADUIS AND RETURN.



LGKZNG07-2022-MAY

REGION: ALL

Application Number: APP0140226

3) Applicant: J LUTHULI

ID NO. 8803075750082 Association: OSIZWENI TAXI ASSOCIATION

Existing Licence Holder: J.S ZULU 5)

ID NO. 5704255501084

Gazette Number: LGKZNG07-2022-MAY 2)

Applicant Address: 4) P.O BOX 76271 OSIZWENI 2952

Existing Licence Holder Address: 6)

P.O. BOX 76105 OSIZWENI KWAZULU-NATAL

Operating Licence Number: LGKZN0103000430 8)

1 X 13 (SEATED) + 0 (STANDING) 10)

Type of application: NORMAL TRANSFER 7)

9) Vehicle Type: MINIBUS

11) Region: AMAJUBA

12.1 2100F52100F500047716 - OSIZWENI TO NEWCASTLE

(A) OSIZWENI TAXI ASSOCIATION ROUTES TO NEWCASTLE STARTING POINTS

(A) SUBJECTION C OSIZWENI (BOB'S SHOPPING COMPLEX).

(A) TURN LEFT TO KHUZANI SHOPPING COMPLEX ON THE INTERSECTIONTURN LEFT TO MSOMI, PROCEED AND TURN RIGHT TO MAKHANYA

(A) TURN LEFT TO KHUZANI SHOPPING COMPLEX ON THE INTERSECTIONTURN LEFT TO MSOMI, PROCEED AND TURN RIGHT TO MAKHANYA ROAD, PROCEED TILL INTERSECTION AND TURN RIGHT FIVE STAR SHOPPINGCENTRE, TURN LEFT TO XOLANI HIGH SCHOOL ROAD, PROCEED TILLINTERSECTION AND TURN RIGHT TO EMPOMPINI CENTRE THEN TURNLEFT TO (R34) NEWCASTLE ROAD.

(B) TURN RIGHT TO LONG HOMES AREA, PROCEED AND TURN LEFT TO TOPRANK, PROCEED UNTIL VALLEY CAFE INTERSECTION AND TURN RIGHTTO POLICE STATION ROAD AND ON THE INTERSECTION TURN LEFT TO WARD SIX, ZAMAZAMA, PROCEED TILL MAKHASANA INTERSECTION AND TURN RIGHT, PROCEED AND TURN LEFT TO EMPOMPINI, TURN LEFT TO(R34) NEWCASTLE ROAD.

(C) PROCEED AND TURN LEFT TO EMPOMPINI, TURN LEFT TOTOP RANK, PROCEED TILL VALLEY CAFE INTERSECTION, PROCEEDTILL EGAGASINI GENERAL DEALER, PHUMLA MQASHI GENERAL DEALER, MAKHASANA GENERAL DEALER PROCEED AND TURN LEFT TO EMPOMPINIAREA AND TIERN LEFT TO REPAYING FOR TO SEAD THE ROAD.

AND TURN LEFT TO (R34)NEWCASTLE ROAD.

TO NEWCASTLE

(A) PROCEED FROM MATHUKUSA INTERSECTION WITH (R34) NEWCASTLEROAD TILL N11 (NATIONAL ROAD)TURN TO LEFT TO N11 THEN TURNRIGHT TO LADYSMITH ROAD, ALLEN STREET AND TURN LEFT TOKIRKLAND STREET TURN RIGHT TO VOORTREKKER AND TO TONEWCASTLE TERMINUS AND

(B) PROCEED FROM MATHUKUSA INTERSECTION WITH (R34) NEWCASTLEROAD TILL INTERSECTION TURN RIGHT TO N11 (NATIONAL ROAD)
ANDPROCEED TILL THE LEFT OFF-RAMP TO ALBERT WESSEL DRIVE ANDPROCEED TO THE THIRD INTERSECTION AND TURN RIGHT TOLADYSMITH ROAD, ALLEN STREET AND TURN LEFT TO EITHERMURCHISON OR KIRKLAND STREET TURN RIGHT TO VOORTREKKER ROADTO NEWCASTLE TERMINUS AND RETURN ALONG THE RESERVE ROUTE TOOSIZWENI. CONDITIONS: NO PICKING UP OR DROPPING OFF ON THE N34 AND N11

2202BS2100F500050319 - OSIZWENI TO NEWCASTLE

FROM SECTION C OSIZWENI (BOB?S SHOPPING COMPLEX)

(A) TURN LEFT TO KHUZANI SHOPPING COMPLEX ON THE INTERSECTION TURN LEFT TO MSOMI, PROCEED AND TURN RIGHT TO MAKHANYA ROAD, PROCEED TILL INTERSECTION AND TURN RIGHT TO FIVE STAR SHOPPING CENTRE, TURN LEFT TO XOLANI HIGH SCHOOL ROAD, PROCEED TILL INTERSECTION AND TURN RIGHT TO EMPOMPINI CENTRE THEN TURN LEFT TO (Pa/4) NEWCASTLE ROAD.

(B) TURN RIGHT TO LONG HOMES AREA, PROCEED AND TURN LEFT TO TOP RANK, PROCEED UNTIL VALLEY CAFÉ INTERSECTION AND TURN RIGHT TO POLICE STATION ROAD AND ON THE INTERSECTION TURN LEFT TO WARD SIX, ZAMAZAMA, PROCEED TILL MAKHASANA INTERSECTION AND TURN RIGHT TO PROCEED AND TURN LEFT TO EMPOMPINI, TURN LEFT TO (PB/4) NEWCASTLE ROAD.

(C) PROCEED TO OSIZWENI HIGH SCHOOL TURN LEFT AND TURN RIGHT TO TOP RANK, PROCEED TILL VALLEY CAFÉ INTERSECTION, PROCEED TILL EGAGASINI GENERAL DEALER, PHUMLA MOASHI GENERAL DEALER, MAKHASANA GENERAL DEALER, PROCEED AND TURN LEFT TO EMPOMPINI AREA AND TIERS I FET TO (PB/4) NEWCASTLE ROAD.

AND TURN LEFT TO (R34) NEWCASTLE ROAD.

TO NEWCASTLE

A) PROCEED FROM MATHUKUSA INTERSECTION WITH (R34) NEWCASTLE ROAD TILL N11 (NATIONAL ROAD) TURN TO LEFT TO N11 THEN TURN RIGHT TO LADYSMITH ROAD, ALLEN STREET AND TURN LEFT TO KIRKLAND STREET TURN RIGHT TO VOORTREKKER ROAD AND TO NEWCASTLE TERMINUS AND RETURN

B) PROCEED FROM MATHUKUSA INTERSECTION WITH (R34) NEWCASTLE ROAD TILL INTERSECTION TURN RIGHT TO N11 (NATIONAL ROAD) AND PROCEED TILL THE LEFT OFF-RAMP TO ALBERT WESSEL DRIVE AND PROCEED TO THE THIRD INTERSECTION AND TURN RIGHT TO LADYSMITH ROAD ALLEN STREET AND TURN LEFT TO EITHER MURCHISON OR KIRKLAND STREET, TURN RIGHT TO VOORTREKKER ROAD TO NEWCASTLE TERMINUS

12.3 2100F52207J510189161 - NEWCASTLE TO VRYHEID

CONDITIONS: NO PICKING UP OR DROPPING OFF ON THE R34 AND N11

FROM SIZWE TAXI RANK IN NEWCASTLE JOIN VOORTREKKER STREET LEFT INTO MURCHISON STREET RIGHT INTO ALLEN STREET CONTINUE ALONG LADYSMITH ROAD, LEFT INTO R23 RIGHT INTO UTRECHT ROAD RIGHT INTO R34 LEFT AT BLOOD RIVER TO R34 INTO VRYHEID CONTINUE ALONG KERK STREET TO THE STATION TAXI RANK IN VRYHEID AND RETURN OVER THE SAME ROUTE.

TIME TABLE: AS AND WHEN REQUIRED TARIFF: AS PER AGREEMENT RESTRICTION: BETWEEN NEWCASTLE AND VRYHEID NO PERSONS WILL BE PICKED UP AND ALSO BETWEEN VRYHEID AND NEWCASTLE.



GAZETTE LGKZNG07-2022-MAY

REGION: ALL

| 12.4 | 2202BQ11001710189156 - NEWCASTLE TO BENONI

LONG DISTANCE NEWCASTLE TO BENONI AND BACK STARTING POINT

STARTING POINT NEWCASTLE TO BENOM AND BACK STARTING FOINT

STARTING POINT NEWCASTLE TERMINUS FROM TERMINUS TURN LEFT TO VOORTREKKER STREET AND TURN LEFT TO KIRKLAND STREET AND TURN LEFT TO ALLEN STREET. PROCEED TILL OFF-RAMP AND TURN LEFT TO N1 (NATIONAL ROAD) TO VOLKSRUST (NO PICKING UP OR DROPPING OFF IN VOLKRUST). FROM N11 PROCEED TILL LANGSNEK STREET, VOLKSRUST. PROCEED TILL JOUBERT STREET AND TURN LEFT TO DAN PIENAAR STREET AND TURN RIGHT TO R23 TO STANDERTON (NO PICKING UP OR DROPPING OFF IN STANDERTON). PROCEED TILL BOTHA STREET, STANDERTON. PROCEED TILL LOMBARD STREET AND TURN LEFT TO R23 TO REIDELBERG (NO PICKING UP OR DROPPING OFF IN HEIDELBERG), R42 PAST NIGEL, R51 TO SPRINGS, PROCEED AND TURN LEFT TO N17 AND TURN LEFT TO R29 TO SPRINGS AND TURN LEFT TO ERMELO ROAD. PROCEED TILL SOOND AVENUE TURN RIGHT TO SPRINGS TAXI RAMK (DRO OFF ON FORWARD JOURNEY ONLY). FROM THERE TURN RIGHT TO SECOND STREET AND STREET AND TURN LEFT TO FOURTH AVENUE AND PROCEED TILL R51 TO BENON! AND TURN RIGHT TO PAUL KRUGER AND TURN LEFT TO MAIN REEF ROAD AND TURN LEFT TO WILSTEARD AVENUE AND TURN LEFT TO HARPUR EVE STREET AND TURN RIGHT TO BENON! STATION TAX! RAMK TO LUTON ROAD AND TURN LEFT TO LITON ROAD AND TURN RIGHT TO LITON ROAD AND TURN LEFT TO LITON ROAD AND TURN LEFT TO COMMISSIONER STREET AND TURN LEFT TO LANCASTER ROAD, TURN RIGHT TO BARRY MARAIS ROAD AND TURN RIGHT TO LITON ROAD AND TURN LEFT TO COMMISSIONER STREET AND TURN LEFT TO VAN DYK ROAD. TURN RIGHT TO BARRY MARAIS ROAD AND TURN RIGHT TO R33 TO HEIDELBERG, RETURN VIA SAME ROADS AS FORWARD JOURNEY VIA HEIDELBERG, STANDERTON, VOLKSRUST.

3)



GAZETTE

LGKZNG07-2022-MAY

REGION: ALL

Application Number: APP0140237

Applicant: MR NHLEKO ID NO. 5010305442083

Association: MADADENI TAXI OWNERS ASSOCIATION

Existing Licence Holder: NOT APPLICABLE 5)

ID NO. NOT APPLICABLE

- Type of application: NEW OPERATING LICENCE 7)
- Vehicle Type: MINIBUS 91
- Region: AMAJUBA 11)

- Gazette Number: LGKZNG07-2022-MAY 2)
- **Applicant Address:** 4) PO BOX 1159 VOLKRUST KWA-ZULU NATAL 2470
- **Existing Licence Holder Address:** 6) NOT APPLICABLE

- Operating Licence Number: LGKZN0103000802 8)
- 1 X 15 (SEATED) + 0 (STANDING) 10)

2100F52100BF10057627 - NEWCASTLE TO LADYSMITH. FROM NEWCASTLE APPROVED TAXI RANK PROCEED ACROSS TERMINUS STREET ENTER VOORTREKKER STREET TURN LEFT AT KIRKLAND STREET, TURN RIGHT ENTER ALLEN STREET, TURN RIGHT TO NI1 JOIN CRAWCHAW STREET, TURN LEFT ENTER LADYSMITH APPROVED TAXI RANK RETURN WITH THE SAME ROUTE TO NEWCASTLE. 12.1

12.2 2100F582026010057648 - NEWCASTLE TO ERMELO

> FROM NEWCASTLE TAXI RANK EXIT WITH VOLKTREKKER STREET AND TURN LEFT TO34 KIRKLAND STREET AND TURN LEFT TO31 ALLEN STREET AND TURN LEFT TO JOIN N11 ROAD TO VOLKRUST ENTER TO VOLKRUST WITH LAINGSNEK STREET AREMESFORT ENTER WITH N11 ROAD TO ERMELO WITH KIRK STREET AND TURN RIGHT TO JOUBERT STREET AND TURN LEFT TO ENNIS STREET AND TURN RIGHT TO NAUDE STREET TO APPROVED ERMELO TAXI RANK AND RETURN USING THE SAME ROUTE

12.3 2100F58201I410057649 - NEWCASTLE TO PIET RETIET

FROM NEWCASTLE TAXI RANK EXIT WITH VOLKTREKKER STREET AND TURN LEFT TO F84 KIRKLAND STREET AND TURN LEFT TO 31 ALLEN STREET AND TURN LEFT VOLKRUST ROAD N11 ROAD TO VOLKRUST WITH LAINGSNEK STREET AND TURN RIGHT TO ROAD F843 TO WAKKERSTROOM TO AMABOLA ENTER WITH R543 TO PIET RETIEF ENTER WITH KRUGER STREET AND TURN WITH WEST END STREET AND TURN LEFT WITH BRAND STREET AND TURN LEFT WITH BRAND STREET AND TURN LEFT WITH MARK STREET ENTER INTO APPROVED TAXI RANK IN PIET RETIEF AND RETURN USING THE SAME ROUTE.

2100F57100LX10057655 - NEWCASTLE TO VREDE FROM NEWCASTLE TAXI RANK EXIT WITH VOLKTREKKER STREET TURN LEFT TO34 KIRKLAND STREET TURN LEFT TO 31 ALLEN STREET AND TURN LEFT TO VREDE AND TURN RIGHT TO P543 TURN LEFT WITH KERK STREET AND TURN RIGHT WITH CILLERS STREET TO APPROVED VREDE TAXI RANK AND RETURN USING THE SAME ROUTE.

12.5 2100F571005R10057656 - NEWCASTLE TO FRANKFORT

FROM NEWCASTLE TAXI RANK EXIT WITH VOORTREKKER STREET AND TURN LEFT TO34 KIRKLAND STREET AND TURN LEFT TO31 ALLEN STREET AND TURN LEFT TO ROAD R34 TURN RIGHT TO R103 AND TURN LEFT TO R34 ENTER WITH BACK STREET FRANKFORT WITH RIGHT AND TURN RIGHT NAMAHADI STREET ENTER INTO APPROVED TAXI RANK IN FRANKFORT AND RETURN USING THE SAME ROUTE.

12.6 2100F51205S210057657 - NEWCASTLE TO VEREENIGING

> FROM NEWCASTLE TAXI RANK EXIT WITH VOLKTREKKER STREET AND TURN LEFT TO34 KIRKLAND STREET AND TURN LEFT TO31 ALLEN STREET AND TURN LEFT TO ROAD R34 TURN RIGHT TO R103 AND TURN LEFT TO R51 AND TURN RIGHT TO ROAD N3 AND TURN LEFT R54 TO VEREENIGING ENTER THE GENGHERTZOG STREET TURN RIGHT WITH STADICITY AND TURN LEFT TO UNION STREET AND TURN LEFT TO BEACON FIELD ENTER TO APPROVED VEREENIGING TAXI RANK AND RETURN USING THE SAME ROUTE.

12.7 2100F58207B610057659 - NEWCASTLE TO AMERSFOORT

FROM NEWCASTLE TAXI RANK EXIT WITH TERMINUS STREET TURN LEFT WITH34 KIRKLAND STREET AND TURN LEFT TO31 ALLEN STREET AND JOIN N11 ROAD TO VOLKRUST ENTER VOLKRUST WITH LAINGSNEK STREET N11 AMERSFOORT ENTER WITH SCHEDING STREET INTO APPROVED TAXI

12.8 2100E582025I 10057652 - NEWCASTLE TO BETHAL

2100763223511097632 - NEW CASTLE TO BETHAL
FROM NEW CASTLE TAXI RANK EXIT WITH VOLTREKKER STREET AND TURN LEFT TO R4 KIRKLAND STREET AND TURN LEFT TO 31 ALLEN STREET
ENTER TO VOLKRUST WITH LAINGSNEK TO AMEEFOORT M1 ENTER WITH SCHEPING STREET, TURN LEFT TO SYBRANDS VAN NIE KERK STREET R9
TO MARGEZON ENTER WITH R39 TURN RIGHT TO R17, TURN RIGHT TO R39 TO BETHAL TURN LEFT N17 ERMELO ROAD ENTER TO BETHAL SCHWEPING STREET, TURN LEFT TO CHURCH STREET TURN LEFT AND TURN RIGHT TO CLER STREET TO APPROVED TAXI RANK TO BETHAL AND RETURN USING THE SAME ROUTE.

12.9

2100F57207DR10057654 - NEWCASTLE TO MEMELSDORP
FROM NEWCASTLE TAXI RANK EXIT VOLTREKKER STREET TURN LEFT TO34 KIRK STREET TURN LEFT TO31 ALLEN STREET AND TURN LEFT TO ROAD
R34 TO MEMEL TURN RIGHT WITH EELIFEES STREET TO APPROVED MEMELSDORP TAXI RANK AND RETURN USING THE SAME ROUTE.

12.10 2202BR1205D010057666 - MADADENI TO GERMISTON

22028Y1205UT10U57666 - MADADENI TO GERMISTON
FROM MADADENI CHECKERS LEFT TO BEER WHOLESALE, TURN RIGHT BETWEEN SECTION 5 AND SECTION 2 TURN RIGHT TO MAJUBA COLLEGE
PASS MAGISTRATE OFFICE PROCEED TO TURN RIGHT AT INCAGANE RIVER PROCEED TO MATUKUZA ROBOT PROCEED STRAIGHT TO RAILWAY
STATION KARBOCHEM, TURN LEFT ENTER ROAD M11 AND TURN RIGHT INTO ALLEN STREET TO NEWCASTLE LEFT R34 RIGHT R103 RIGHT M2 NORTH LEFT TO RAILWAY STREET GERMISTON TAXI RANK AND RETURN.

12.11

2100F58202BV10057643 - NEWCASTLE TO VOLKSRUST FROM NEWCASTLE TAXI RANK EXIT WITH VOLTREKER STREET, TURN LEFT TO R34 KIRKLAND STREET AND TURN LEFT TO 31 ALLEN STREET, TURN LEFT TO N11 ROAD VOLKRUST ENTER TO VOLKRUST WITH LAINGNEK STREET, TURN LEFT TO SAREL CILLIERS STREET AND TURN RIGHT INTO APPROVED VOLKSRUST TAXI RANK AND RETURN RIGHT WITH LOUWES STREET, TURN RIGHT TO LAINGSNEK STREET RETURNING USING THE SAME

12.12 2202BQ8100JS10057644 - NEWCASTLE TO STANDERTON

2202D001003704T- INVOSCIE TO STANDENTON
FROM NEWCASTLE TAXI RANK EXIT WITH VOLKTREKER STREET TURN LEFT TO R34 KIRKLAND STREET AND TURN LEFT 31 ALLEN STREET AND TURN
TO JOIN ROAD N11 TO VOLKRUST TO ENTER VOLKRUST WITH LAINGSNEK STREET AND TURN LEFT TO JOUBERT AND TURN RIGHT TO DANPIENAAR
STREET ROAD R23ENTER STANDERTON WITH BOTHA STREET TURN RIGHT TO VRY STREET ENTER TO APPROVED STRANDERTON TAXI RANK EXIT WITH ANDRIES PRETORIUS STREET AND RETURN USING THE SAME ROUTE

12.13 2100F58203DW10057647 - NEWCASTLE TO SECUNDA

FROM NEWCASTLE TAXI RANK EXIT WITH VOLTREK STREET AND TURN LEFT TO R4 KIRKLAND STREET AND TURN LEFT TO 31 ALLEN STREET AND TURN LEFT TO JOIN N11 ROAD TO VOLKRUST ENTER TO VOLKRUST WITH LAINGSNEK STREET AND TURN LEFT TO JOUBERT STREET AND TURN RIGHT TO LOMBATH STREET AND TURN LEFT BOUMANN STREET FOO AND TURN RIGHT TO LOMBATH STREET AND TURN LEFT BOUMANN STREET R50 AND TURN RIGHT TO ROAD R46 AND TURN RIGHT AO LUTHULI STREET AND TURN THEFT TO SEOKODIBENG ENTER TO APPROVED SECUNDA TAXI RANK WITH PAUL KRUGER STREET EXIT WITH ETTINNE ROSSEAU RETURNING THE SAME ROUTE.



LGKZNG07-2022-MAY REGION: ALL

| 12.14 | 2202BQ8203FF10189337 - NEWCASTLE TO WITBANK

FROM NEWCASTLE TAXI RANK EXIT WITH VOLTREKKER STREET AND TURN LEFT TO34 KIRKLAND STREET AND TURN LEFT INTO 31 ALLENSTREET ENTER VOLKRUST WITH LAINGSNEK STREET TO AMESFOORT N11 ENTER WITH SCHEOING STREET TURN LEFT TO SYBRAND VAN NIE KERK STREET R39 TO MARGEZON ENTER WITH R39 TURN RIGHT TO R17 TURN LEFT TO R39 TO BETHAL ENTER WITH R545.



LGKZNG07-2022-MAY

REGION: ALL

Application Number: APP0140264

Applicant: RV MSIMANGA 3) ID NO. 5601215301086 Association: NOT AVAILABLE

Existing Licence Holder: NOT APPLICABLE 5)

ID NO. NOT APPLICABLE

Type of application: NEW OPERATING LICENCE

Vehicle Type: MIDIBUS

Region: AMAJUBA 11)

2) Gazette Number: LGKZNG07-2022-MAY

4) **Applicant Address:** 6708 NHLEKO STREET OSIZWENI

Existing Licence Holder Address: NOT APPLICABLE 6)

Operating Licence Number: NOTAVAILABLE 8)

1 X 29 (SEATED) + 0 (STANDING) 10)

KZPRERC2867394 - SCHOLARS AND THEIR PERSONAL EFFECTS:
NO.6708 BLAAUWBOSCH, OSIZWENI TOWNSHIP TO SIZAKANCANE PRIMARY SCHOOL
STARTING POINT HOUSE NO.6708 BLAAUWBOSCH (OSIZWENI TOWNSHIP) WITH FIVE (5) CHILDREN, DRIVE STRAIGHT TURN RIGHT DRIVE STRAIGHT
TO HOUSE NO.529 BLAAUWBOSCH (OSIZWENI TOWNSHIP) PICK-UP EIGHT (8) CHILDREN, DRIVE STRAIGHT TURN LEFT DRIVE STRAIGHT REACH TJUNCTION, TURN LEFT DRIVE STRAIGHT PASS MALINDI STORE BLAAUWBOSCH (OSIZWENI TOWNSHIP) PRIVE STRAIGHT TURN RIGHT, DRIVE
STRAIGHT TO HOUSE NO.419 BLAAUWFIOSCH (OSIZWENI TOWNSHIP) PICK-UP EIGHT (8) CHILDREN, DRIVE STRAIGHT TURN LEFT, DRIVE STRAIGHT TURN LEFT DRIVE STRAIGHT TURN LEFT, DRIVE STRAIGHT TURN LEFT, DRIVE STRAIG 12.1



LGKZNG07-2022-MAY

REGION: ALL

Application Number: APP0140285

Applicant: S MTSHALI 3) ID NO. 7804045970082

Association: EDENDALE ESIGODINI TAXI ASSOCIATION

Existing Licence Holder: NOT APPLICABLE 5) ID NO. NOT APPLICABLE

Type of application: NEW OPERATING LICENCE

Vehicle Type: MINIBUS

Region: UMGUNGUNDLOVU 11)

Gazette Number: LGKZNG07-2022-MAY 2)

Applicant Address: 4) P.O. BOX109 EDENDALE 3201

Existing Licence Holder Address: 6) NOT APPLICABLE

8) Operating Licence Number: LGKZN0403001593

1 X 15 (SEATED) + 0 (STANDING) 10)

12.1 2202GR2100H300049114 - ESIGODINI TO PIETERMARITZBURG

ESIGODINI ROUTE

FROM ESIGODINI TERMINUS THROUGH GEORGETOWN ROAD 6 TO MUNICIPAL ROAD 7 INTO EDENDALE ROAD RIGHT INTO LONGMARKET STREET LEFT INTO RETIEF STREET TO DESTINATION AT RETEIF STREET TERMINAL. FROM DESTINATION ALONG PIETERMARITZ STREET LEFT INTO WEST STREET RIGHT INTO LOOP STREET LEFT INTO EDENDALE ROAD TO MUNICIPAL ROAD 7 THROUGH GEORGETOWN ROAD 6 TO ESIGODENI TERMINUS.

12.2 22069B2100H300049115 - EDENDALE TO PIETERMARITZBURG

EDENDALE ROUTE

EDENDALE ROUTE
FROM GEORGETOWN LIBRARY TERMINUS THROUGH GEORGETOWN ROAD 6 TO MUNICIPAL ROAD 7 TO EDENDALE ROAD. RIGHT INTO LONGMARKET
STREET LEFT AT RETIEF STREET LEFT AT PIETERMARITZ STREET TO DESTINATION AT ASMALLS CAR PARK SITE OFF PIETERMARITZ STREET. FROM
DESTINATION ALONG PIETERMARITZ STREET LEFT INTO WEST STREET. RIGHT INTO LOOP STREET LEFT INTO EDENDALE TO MUNICIPAL ROAD
THROUGH GEORGETOWN ROAD 6 TO ORIGIN AT GEORGETOWN LIBRARY TERMINUS.

12.3 2206952100H300049117 - EDENDALE TO PIETERMARITZBURG

FROM TERMINUS AT ENHLAZATSHE THROUGH GEORGETOWN ROAD5 TO MUNICIPAL ROAD7 LEFT INTO EDENDALE ROAD RIGHT AT LONGMARKET STREET LEFT AT RETIEF STREET LEFT AT PIETERMARITZ STREET TO DESTINATION POINT AT ASMALLS CAR PARK OFF PIETERMARITZ STREET. FROM DESTINATION ALONG PIETERMARITZ STREET LEFT INTO WEST STREET RIGHT AT LOOP STREET LEFT AT EDENDALE ROAD TO MUNICIPAL ROAD THROUGH GEORGETOWN ROAD 5 TO ENHLAZATSHE TERMINUS

12.4 2206952100H300049113 - SMERO TO PIETERMARITZBURG

SMERO ROLITE

SMERO ROUTE
FROM SMERO TERMINUS AT WATERWORKS THROUGH GEORGETOWN ROADS,9, 8, 6 TURN RIGHT TO MUNICIPAL ROAD 7 TO EDENDALE ROAD RIGHT
AT LONGMARKET STREET LEFT AT RETIEF STREET LEFT AT PIETERMARITZ STREET TO DESTINATION AT ASMAL'S CAR PARK OFF PIETERMARITZ
STREET FROM DESTINATION ALONG PIETERMARITZ STREET LEFT INTO WEST STREET RIGHT AT LOOP STREET LEFT INTO EDENDALE ROAD TO
MUNICIPAL ROAD 7 GEORGETOWN ROADS 6, 8, 8 9 TO SMERO TERMINUS AT WATERWORKS.



LGKZNG07-2022-MAY

REGION: ALL

Application Number: APP0140299

3) Applicant: SJ MAHLABA

ID NO. 6606195384084 Association: OSIZWENI TAXI ASSOCIATION

Existing Licence Holder: NOT APPLICABLE 5) ID NO. NOT APPLICABLE

Type of application: NEW OPERATING LICENCE

Vehicle Type: MINIBUS 9)

Region: AMAJUBA 11)

7)

2) Gazette Number: LGKZNG07-2022-MAY

4) **Applicant Address:** P.O. BOX 2701 NEWCASTLE KWAZULU-NATAL 2940

Existing Licence Holder Address: 6) NOT APPLICABLE

Operating Licence Number: LGKZN0103000290 8)

1 X 15 (SEATED) + 0 (STANDING) 10)

12.1 2100F52100F500047716 - OSIZWENI TO NEWCASTLE

(A) OSIZWENI TAXI ASSOCIATION ROUTES TO NEWCASTLE STARTING POINTS

1. FROM SECTION C OSIZWENI (BOB'S SHOPPING COMPLEX).

(A) TURN LEFT TO KHUZANI SHOPPING COMPLEX ON THE INTERSECTIONTURN LEFT TO MSOMI, PROCEED AND TURN RIGHT TO MAKHANYA

ROAD PROCEED TILL INTERSECTION AND TURN RIGHT FIVE STAR SHOPPINGCENTRE, TURN LEFT TO XOLANI HIGH SCHOOL ROAD, PROCEED

TILLINTERSECTION AND TURN RIGHT TO EMPOMPINI CENTRE THEN TURNLEFT TO (R94) NEWCASTLE ROAD.

(B) TURN RIGHT TO LONG HOMES AREA, PROCEED AND TURN LEFT TO TOPRANK, PROCEED UNTIL VALLEY CAFE INTERSECTION AND TURN RIGHTTO

POLICE STATION ROAD AND ON THE INTERSECTION TURN LEFT TOWARD SIX, ZAMAZAMA, PROCEED TILL MAKHASANA INTERSECTION AND TURN

RIGHT, PROCEED AND TURN LEFT TO EMPOMPINI, TURN LEFT TO (R94) NEWCASTLE ROAD.

(C) PROCEED TO OSIZWENI HIGH SCHOOL TURN LEFT AND TURN RIGHT TOTOP RANK, PROCEED TILL VALLEY CAFE INTERSECTION, PROCEEDTILL

EGAGASINI GENERAL DEALER, PHUMLA MQASHI GENERAL DEALER, MAKHASANA GENERAL DEALER PROCEED AND TURN LEFT TO EMPOMPINIAREA

AND TURN LEFT TO (R34)NEWCASTLE ROAD.

TO NEWCASTLE

(A) PROCEED FROM MATHUKUSA INTERSECTION WITH (R34) NEWCASTLEROAD TILL N11 (NATIONAL ROAD)TURN TO LEFT TO N11 THEN TURNRIGHT TO LADYSMITH ROAD, ALLEN STREET AND TURN LEFT TOKIRKLAND STREET TURN RIGHT TO VOORTREKKER AND TO TONEWCASTLE TERMINUS AND RETURN.

NE ONN. B) PROCEED FROM MATHUKUSA INTERSECTION WITH (R34) NEWCASTLEROAD TILL INTERSECTION TURN RIGHT TO N11 (NATIONAL ROAD) (A) PROCEED TILL THE LEFT OFF-RAMP TO ALBERT WESSEL DRIVE ANDPROCEED TO THE THIRD INTERSECTION AND TURN RIGHT TO LADYSMITH ROAD, ALLEN STREET AND TURN LEFT TO EITHERMURCHISON OR KIRKLAND STREET TURN RIGHT TO VOORTREKKER ROADTO NEWCASTLE TERMINUS AND RETURN ALONG THE RESERVE ROUTE TOOSIZWENI. CONDITIONS: NO PICKING UP OR DROPPING OFF ON THE N34 AND N11

This gazette is also available free online at www.gpwonline.co.za



LGKZNG07-2022-MAY

REGION: ALL

Application Number: APP0140303

Applicant: ES NGCOBO ID NO. 6304246026082

3)

Association: MPUMALANGA AND DISTRICT TAXI ASSOCIATION

Existing Licence Holder: NOT APPLICABLE 5) ID NO. NOT APPLICABLE

Type of application: NEW OPERATING LICENCE

Vehicle Type: MINIBUS

Region: DURBAN WEST 11)

Gazette Number: LGKZNG07-2022-MAY

Applicant Address: 4) D177 MR 481 MAIN ROAD DLAMINI AREA GEORGEDALE

Existing Licence Holder Address: 6) NOT APPLICABLE

8) Operating Licence Number: LGKZN1503001113

1 X 15 (SEATED) + 0 (STANDING) 10)

12.1 22065P22065Q00052034 - MPUMALANGA TAXI RANK TO CATO RIDGE AND ABBATOIR

FROM MPUMALANGA TAXI RANK – MEYIWA MAIN ROAD, TURN LEFT 2011 STREET, TURN RIGHT 74095 STREET, TURN LEFT P385 BECOMING R103/P1-3, TURN LEFT P423 / EDDY HAGAN, DRIVE INTO CATO RIDGE ABBATTOIR TAXI RANK AND RETURN BACK ON THE SAME ROUTE.

2)

22065P22065F10052033 - MPUMALANGA - CAMPERDOWN

INBOUND: FROM MPUMALANGA

ROUTE: P385, N3, P418, CHURCH STREET, VR PLANK SQUARE TO CAMPERDOWN TAXI RANK-ADJACENT TO CAMPERDOWN STATION (KPC0021).

OUTBOUND: FROM CAMPERDOWN TAXI RANK – ADJACENT TO CAMPERDOWN STATION (KPC0021) ROUTE: VR PLANK SQUARE, SHEPSTONE, BISHOP, P418, N3, P385 TO MPUMALANGA.

12.3 22065P22065P00052035 - MPUMALANGA TAXI RANK TO UMLAAS ROAD.

INBOUND: FROM MPUMALANGA TAXI RANK, TURN RIGHT TO MEYIWA MAIN ROAD, TURN LEFT2011 STREET, TURN RIGHT74095 STREET, TURN LEFT P385 TURN LEFT R603

ROUTE: GEORGEDALE, CATO RIDGE, CAMPERDOWN DESTINATION UMLAAS ROAD.

OUTBOUND: FROM UMLAAS ROAD, R603, N3, MPUMALANGA / INCHANGA / CATO RIDGE OFF-RAMP – JOIN R103, TURN RIGHT GEORGEDALE ROAD,

ROUTE: CAMPERDOWN, CATO RIDGE, GEORGEDALE DESTINATION MPUMALANGA TOWNSHIP (ALL SECTIONS INCLUDING EMALANGENI).

22065P22019O10052040 - MPUMALANGA TAXI RANK TO MATATIELE. 12.4

INBOUND: FROM MPUMALANGA TAXI RANK, TURN RIGHT TO MEYIWA ROAD, TURN LEFT TO GEORGEDALE ROAD, JOIN RIO3, N3 TO

PIETERMARITZBURG, AND TURN OFF TO R56 UMLAAS ROAD. ROUTE: RICHMOND, IXOPO, UMZIMKHULU, KOSTAD TO OFFLOAD MATATIELE, MARKET STREET, STATION ROAD, INTO MATATIELE TAXI RANK.

OUTBOUND: FROM MATATIELE TAXI RANK, STATION ROAD, MARKET ROAD 56 TO UMLAAS ROAD ROUTE: UMLAAS ROAD, CAMPERDOWN, CATO RIDGE GEORGEDALE TO MPUMALANGA TOWNSHIP AND EMALANGENI.

12.5 22065K2206R400052047 - MPUMALANGA TO WESTMEAD

> FROM MPUMALANGA TAXI RANK ON MEYIWA MAIN ROAD, TURN LEFT2011 STREET, TURN RIGHT74095 STREET, TURN RIGHT P385, TURN RIGHT N3, PASS MARIANHILL TOLL PLAZA, LEFT RICHMOND ROAD, LEFT WESTMEAD ROAD, LEFT ALEXANDER ROAD, RIGHT TRAFFORD ROAD, LEFT RICHMOND ROAD, LEFT SWANFIELD ROAD, LEFT INTO TAXI HOLDING ON COMMERCIAL ROAD AND RETURN BACK ON THE SAME ROUTE TO ALL UNITS WITHIN

22065K2206LS00052048 - MPUMALANGA TAXI RANK TO DURBAN. 12.6

> FROM MPUMALANGA TAXI RANK ON MEYIWA MAIN ROAD. TURN LEFT2011 STREET, TURN RIGHT74095 STREET, TURN RIGHT P385, TURN RIGHT N3. PASS MARRIANHILL TOLL PLAZA, OR N3, LEFT M13, LEFT OLD MAIN ROAD PINETOWN, RIGHT STAPLETON ROAD, LEFT M13, LEFT M3, LEFT INTO BEREA ROAD NORTH, RIGHT INTO BEREA ROAD, INTO WEST STREET, LEFT TURN RUSSELL STREET AND RANK AT THE INTERSECTION OF RUSSELL STREET AND PINE STREET.

FROM BEREA ROAD NORTH, INTO OLD DUTCH ROAD, INTO ALICE STREET, TURN RIGHT INTO GREY STREET, BECOMING BROAD STREET, RIGHT TURN SMITH STREET, RIGHT TURN RUSSELL STREET AND PROCEED TO RANK AS ABOVE, RETURN TRIP- FROM RANK AT THE INTERSECTION OF PINE STREET, LEFT TURN INTO N3, FROM THE N3 DRIVE BACKWARDS ON THE SAME ROUTE AS THE FORWARD TRIP.

12.7 22065P22068T10052032 - MPUMALANGA - PIETERMARITZBURG (VIA CHURCH STREET

INBOUND: FROM MPUMALANGA, P385, N3, N3/P338 (UMLAAS ROAD) INTERCHANGE, N3, MARKET ROAD INTERCHANGE, N3, BHAMBATHA (GREYTOWN), CHURCH, MASUKWANA (EAST), BOOM STREET TO BOOM / RETIEF TAXI TERMINAL (KPQ0013).

OUTBOUND: FROM BOOM / TAXI TERMINAL (KP00013), BOOM STREET, MASUKWANA STREET (EAST), ECHO ROAD, ORTHMANN, NS. N3/P338 (UMLAAS

ALTERNATIVE - INBOUND

(A) P385, N3, P418, CHURCH STREET, VR PLANK SQUARE (CAMPERDOWN TAXI RANK KPX0021, VR PLANK SQUARE, SHEPSTONE, BISHOP, P418, N3 / P338 (UMLAAS ROAD) INTERCHANGE, N3, MARKET ROAD INTERCHANGE, N3, BHAMBATHA (GREYTOWN), CHURCH STREET, MASUKWANA (EAST),

BOOM.
(B) P385, N3, P418, CHURCH STREET, VR PLANK SQUARE (CAMPERDOWN TAXI RANK KPX0021), VR PLANK SQUARE, SHEPSTONE, BISHOP, P418, N3 /
P338 (UMLAAS ROAD), INTERCHANGE, N3, MARKET ROAD INTERCHANGE, N3, ARMITAGE, CHATTERTON, BOSHOFF, BOOM STREET, RETIEF STREET,
PIETERMARITZ STREET, PINE STREET, BOOM STREET.

ALTERNATIVE - OUTBOUND

(A) BOOM STREET, MASUKWANA (EAST), ECHO, ORTHMANN, N3, N3 / P338 (UMLAAS ROAD) INTERCHANGE, P418, CHURCH STREET, VR PLANK SQUARE. SHEPSTONE. BISHOP. P418. N3. P385.

RESTRICTIONS:
ALONG MARKET ROAD, OFF-RAMP TO MARKET ROAD, ON-RAMP, ONLY OFFLOADING OF PASSENGERS IS PERMITTED. THE LOADING OF PASSENGERS ALONG THIS SECTION OF THE ROUTE IS NOT PERMITTED.



GAZETTE LGKZNG07-2022-MAY

REGION: ALL

12.8 22065P22065P00052043 - MPUMALANGA TO HAMMERSDALE

FROM (ORIGIN): MPUMALANGA TAXI RANK ON MEYIWA MAIN ROAD, TURN LEFT2011 STREET, TURN RIGHT74095 STREET, TURN RIGHT P385, RIGHT TURN KELY ROAD, TURN LEFT ANDERSON ROAD ELANGENI INDUSTRIES AND RETURN BACK ON THE SAME ROUTE TO ALL UNITS WITHIN MPUMALANGA (INCLUDING EMALANGENI)

12.9 22065P2206RK00052046 - MPUMALANGA TAXI RANK TO PINETOWN.

8. FROM MPUMALANGA TAXI RANK ON MEYIWA MAIN ROAD, TURN LEFT2011 STREET, TURN RIGHT74095 STREET, TURN RIGHT P385, TURN RIGHT N3, LEFT M13, PASS EVERTON, MAYTIME STORES, KLOOF, LEFT TURN OLD MAIN ROAD, RIGHT ANDERSON ROAD, LEFT TURN STANFIELD LANE, RIGHT INTO HILL STREET BUS RANK AND RETURN BACK ON THE SAME ROUTE TO ALL UNITS WITHIN MPUMALANGA.



LGKZNG07-2022-MAY

REGION: ALL

1)	Application	Number: APP0140307
----	-------------	--------------------

3) Applicant: MJ XABA

ID NO. 6710025386085

Association: RICHMOND TAXI OWNERS ASSOCIATIONS

Existing Licence Holder: BZ MBHELE 5)

ID NO. 5608285406083

2) Gazette Number: LGKZNG07-2022-MAY

4) **Applicant Address:** P O BOX 1081 RICHMOND 3780

Existing Licence Holder Address: 6)

PO BOX 1018 RICHMOND KWAZULU NATAL KWA-ZULU NATAL 3780

Type of application: NORMAL TRANSFER 7)

Vehicle Type: MINIBUS 9)

Operating Licence Number: LGKZN0403002511 8) 1 X 15 (SEATED) + 0 (STANDING) 10)

11) Region: UMGUNGUNDLOVU

12.1 2206A02206A000051083 - GENGESHE TO RICHMOND.

INBOUND

FROM: GENGESHE ROUTE - PASSING: D684, P121, MR5, SHEPSTONE STREET TO RICHMOND RANK NO.1 SHEPSTONE STREET (KPX0024).

OUTBOUND

FROM: RICHMOND RANK NO.1 SHEPSTONE STREET (KPX0024) ROUTE - PASSING: SHEPSTONE STREET, MF6, P121, D684 TO GENGESHE.

2206A02206A000051085 - NDALENI TO RICHMOND 12.2

INBOUND FROM: NDALENI ROUTE - PASSING: D1229, SHEPSTONE STREET TO RICHMOND RANK NO. 1-SHEPSTONE STREET (KPX0024).

OUTBOUND

FROM: RICHMOND RANK NO. 1-SHEPSTONE STREET (KPX0024) ROUTE - PASSING: SHEPSTONE STREET, D1229

TO NDALENI.

12.3 2206A02206A000051080 - MASANGAZANE TO RICHMOND.

INBOUND: FROM MASANGAZANE – P121/D388 (KPX0025) ROUTE PASSING, P121, SHEPSTONE TO RICHMOND RANK NO.1-OFF SHEPSTONE STREET (KPX0023).

OUTBOUND: FROM RICHMOND RANK NO.1-OFF SHEPSTONE STREET (KPX0023) ROUTE PASSING SHEPSTONE, P121 TO MASANGAZANE - P121/D388

12.4 2206A02206A000051087 - SIMOZOMENI TO RICHMOND.

INBOUND: FROM SIMOZOMENI ROUTE - PASSING D1230, D1229, SHEPSTONE STREET TO RICHMOND RANK NO.1-SHEPSTONE STREET (KPX0024).

OUTBOUND: FROM RICHMOND RANK NO.1-SHEPSTONE STREET (KPX0024) ROUTE - PASSING: SHEPSTONE STREET, D1229, D1231, D1230 TO SIMOZOMENI.

3)



GAZETTE

LGKZNG07-2022-MAY

REGION: ALL

Application Number: APP0140309

Applicant: AN MKHWANAZI ID NO. 6912240766089

Association: MASIHAMBISANE BARA BUFFALO FLATS T.A

Existing Licence Holder: NOT APPLICABLE 5)

ID NO. NOT APPLICABLE

- Type of application: NEW OPERATING LICENCE 7)
- Vehicle Type: MINIBUS
- Region: AMAJUBA 11)

Gazette Number: LGKZNG07-2022-MAY 2)

Applicant Address: 4) PO BOX 1608 NEWCASTLE KWAZULU- NATAL 2940

Existing Licence Holder Address: 6)

NOT APPLICABLE

Operating Licence Number: NOTAVAILABLE 8)

1 X 15 (SEATED) + 0 (STANDING) 10)

12.1 2100F57201BZ10189205 - NEWCASTLE TO BLOEMFONTEIN

> FROM NEWCASTLE TAXI RANK IN TERMINUS STREET LEFT VOORTREKKER TURN LEFT KIRKLAND STRET INTO ALLEN STREET LEFT INTO R84 TURN LEFT INTO R103 TURN RIGHT INTO R714 TURN LEFT INTO R26 CORNER OF OXFORD & GOLD STREET TO BETHLEHEM PROCEED TO WELKOM AND TURN TO BLOEMFONTEIN TAXI RANK AND RETURN.

12.2 2202BQ11008Z10189203 - NEWCASTLE TO JOHANNESBURG

2202BQ11008210189203 - NEWCAST LE TO JOHANNESBURG
NEWCASTLE TO JOHANNESBURG/ BARAGWANATH
FROM NEWCASTLE TO JOHANNESBURG/ BARAGWANATH
FROM NEWCASTLE APPROVED TAXI RANK, PROCEED ACROSS TERNINUS STREET INTO VOORTREKKER STREET, TURN LEFT TO KIRKLAND STREET,
TURN LEFT TO ALLEN STREET, TURN LEFT TO MEMEL ROAD FROM MEMEL ROAD JOIN 184 AND THEN PROCEED UP TO 103 AND THEN RIGHT TO
JOHANNESBURG. PROCEED WITH N3 LEFT INTO M2 WEST AND THEN OFF-RAMP LEFT INTO HARROW ROAD AND THEN LEFT INTO MOSELEY ROAD,
STREET, TURN RIGHT INTO END STREET INTO JEPPE STREET RIGHT INTO VONVEILEGH THEN LEFT INTO PLEIN STREET AND THEN TURN RISSIK
STREET TURN RIGHT BEVIERS STREET TURN LEFT INTO WANDERERS STREET LEFT INTO PARK CITY TAXI RANK. FROM 103 TURN LEFT INTO N12 TURN
LEFT INTO OLD POTCHESTROOM ROAD TURN LEFT INTO BARAGWANATH RANK.

12.3

2202BQ1205S210055712 - NEWCASTLE TO VREENIGING.
FROM NEWCASTLE TAXI RANK IN TERMINUS STREET LEFT VOORTREKKER STREET TURN LEFT KIRKLAND STREET INTO ALLEN STREET LEFT INTO
R34 RIGHT INTO R103 LEFT INTO N3 LEFT INTO R54 LEFT INTO GENERAL HERTZORG ROAD LEFT INTO UNION LEFT TO VEREENING TAXI RANK AN

12.4 2202BQ2100HB10055687 - NEWCASTLE TO EMPANGENI

2202802100H91005687 - NEWCASTLE TO EMPANGENI FROM NEWCASTLE TO EMPANGENI FROM NEWCASTLE TAXI RANK PROCEED ACROOS TERMINUS STREET INTO VOORTREKKER STREET, TURN LEFT AT KIRKLAND STREET, TURN RIGHT AT ALLEN STREET PROCEED STRAIGHT VIA ARBOR PARK SURBURB, TURN LEFT M1 ROAD PROCEED STRAIGHT TURN RIGHT TO P483 ROAD, VIA BLAAUBOSCH OSIZWENI TO UTRECHT, TURN RIGHT AT UTRECHT ROAD INTERSECTION ENTER R94 ROAD PROCEED STRAIGHT, TURN LEFT AT BLOODRIVER ENTER R93 ROAD AND CROSS ROADS STRAIGHT VIA STILWATER BP GARAGE ON ROAD TO VRYHEID, TURN RIGHT ACROSS ROADS BEFORE ENTERING VRYHEID PROCEED ON R34 ROAD VIA VRYHEID. PROCEED STRAIGHT VIA ULUNDI, VIA MELMOTH, TURN LEFT AT ENKWALINI NDUNDULU AREA. PROCEED STRAIGHT ON R34 ENTER EMPANGENI TAXI RANK. RETURN SAME ROUTE TO NEWCASTLE.

2202BQ2202BQ00055682 - MDAKANE TO NEWCASTLE. 12.5

FROM MDAKANE APPROVED TAXI RANK JOIN P38 ROAD PICK AND DROP KILKEEL, MFUNDWENI, FAIBREEZE JOIN P296 JOKIS, SPRINGBOK, NAAS FARM, KWARAMLAN, MAFAHLAWANE, UBUHLEBOMZINYATHI, TOP RANK 1296, 42 COMPLEX OFFLOADING AND LOADING AT ALL POINTS, NINE MILES JOIN P483, CAVAN FARM PICK AND DROP PROCEED TO KWAMATHUKUZA TURN RIGHT ASIPHEPHE DRIVE. ENTER INDUSTRIAL AREA PASS NI JOIN ALBERT STREET, TURN LEFT KIRKLAND STREET, TURN RIGHT VOORTREKKER ST, TURN LEFT TERMINUS ST ENTER TAXI RANK AND RETURN TO SUTHERLAND ST, TURN LEFT YORK ST OR HOSPITAL ST AND TURN RIGHT ALLEN STREET. RESCTRICTIONS ? NO RESTRICTION TO AND FROM.

12.6 2202BQ2202DH10189188 - NEWCASTLE TO LADYSMITH.

> FROM NEWCASTLE APPROVED TAXI RANK PROCEED ACROSS TERMINUS STREET ENTER VOORTREKKER STREET, TURN LEFT AT KIRKLAND STREET TURN RIGHT ENTER ALLEN STREET TURN RIGHT TO M11 JOIN CRAWCHAW STREET, TURN LEFT ENTER LADYSMITH APPROVED TAXI RANK RETURN WITH THE SAME ROUTE TO NEWCASTLE

12.7

2202BQ22068T10055703 - NEWCASTLE TO PIETERMARITZBURG
FROM NEWCASTLE APPROVED TAXI RANK PROCEED ACROSS TERMINUS STREET, ENTER VOORTREKKER STREET, TURN LEFT TO KIRKLAND STREET
TURN RIGHT ENTER ALLEN STREET, TURN LEFT TO M1, TURN LEFT TO HELPMEKKAR ROAD, TURN RIGHT TO PETERS ROAD THROUGH INDUSTRIAL,
TURN RIGHT TO PETERS ROAD TURN RIGHT TO COLENSO ROAD, ROAD TURN RIGHT TO N3, TURN LEFT TO EAST STREET ENTER PIETERMARITZBURG APPROVED TAXI RANK. RETURN WITH THE SAME ROUTE TO NEWCASTLE

2202BQ2206LS10055685 - NEWCASTLE TO DURBAN

FROM NEWCASTLE APPROVED TAXI RANK, PROCEED ACROSS TERMINUS ST, TURN RIGHT AT VOORTREKKER STREET, TURN LEFT TO KIRKLAND STREET, TURN RIGHT ENTER ALLEN STREET PROCEED STRAIGHT, TURN RIGHT TO N1, TURN LEFT TO HELPMEKKAR, TURN RIGHT TO PETERS ROAD, TURN RIGHT COLENSO ROAD, TURN LEFT TO R103, TURN LEFT TO 10,8, PROCEED TO MOOINIVER TOLLGATE, MARIANHILL TOLLGATE, (MA PINETOWN, TURN LEFT TO ALICE STREET TURN LEFT TO ALBERT ROAD, UMNGENI ROAD AND OSBORN ROAD. RETURN WITH THE SAME ROUTE TO NEWCASTLE.

12.9 2202BQ2207WL10055701 - NEWCSATLE TO PONGOLA

> FROM NEWCASTLE TAXI RANK PROCEED STRAIGHT ACROSS TERMINUS STREET INTO VOORTREKKER STREET, TURN LEFT AT KIRKLAND STREET TURN RIGHT AT ALLEN STREET (MAIN STREET) PROCEED STRAIGHT VIA ARBOR PARK SURBURB, TURN LEFT ENTER N1 ROAD, PROCEED STRAIGHT TURN RIGHT INTO R483 VIA OSIZWENI TO UTRECH, TURN RIGHT UTRECHT ROAD INTERSECTION ENTER R34 ROAD PROCEED STRAIGHT, TURN LEFT AT BLOODRIVER ROAD INTERSECTION ENTER R33 AND R34 PROCEED STRAIGHT VIA STILWATER BP GARAGE, TURN RIGHT AT CROSS-ROAD BEFORE REACHING VRYHEID PROCEED ON R34 VIA BHEKUZULU TOWNSHIP ENTER R69 ROAD, LOUWSBURG, TURN LEFT AT ROAD INTERSECTION ENTER R66 ROAD VIA MAGUDU, TURN LEFT ENTER № ROAD PROCEED STRAIGHT ENTER PONGOLA TAXI RANK, RETURN SAME ROUTE TO NEWCASTLE

12.10 2202BQ2207WL10055708 - NEWCASTLE TAXI RANK TO PIET RETIEF

FROM NEWCASTLE TAXI RANK ENTER TERMINUS STREET, TURN RIGHT AT VOORTREKKER STREET, PROCEED STRAIGHT TURN LEFT AT KIRKLAND STREET, TURN LEFT INTO ALLEN STREET PROCEED STRAIGHT, TURN RIGHT AT DE KOCK STREET INTO M1 ROAD PROCEED STRAIGHT, TURN RIGHT AT DE KOCK STREET INTO R543, PROCEED STRAIGHT VIA VUKUZAKHE TOWNSHIP PROCEED ALONG R543 ENTER VAN REBEEK STREET AT WAKKERSTROOM ENTER R543 PROCEED STRAIGHT VIA ZUIDEND STREET PROCEED STRAIGHT TURN LEFT INTO WESTEND STREET ENTER APPROVED PIET RETIEF TAXI RANK. RETURN WITH SAME ROUTE TO NEWCASTLE.

2202BQ7201BZ10055713 - NEWCASTLE TO BLOEMEONTEIN 12.11

22026/2016210099715 - NEWOASTLE TO BLOEWFONTEIN.
FROM NEWCASTLE TAXI RANK IN TERMINUS STREET LEFT VOORTREKKER TURN LEFT KIRKLAND STRET INTO ALLEN STREET LEFT INTO R84 TURN LEFT INTO R103 TURN RIGHT INTO R714 TURN LEFT INTO R26 CORNER OF OXFORD & GOLD STREET TO BETHLEHEM PROCEED TO WELKOM AND TURN TO BLOEMFONTEIN TAXI RANK AND RETURN.



LGKZNG07-2022-MAY REGION: ALL

12.12	2202BQ7203CE10055706 - NEWCASTLE TO QWAQWA FROM NEWCSTLE APPROVED TAXI RANK, PROCEED ACROSS TERMINUS STREET INTO VOORTREKKER STREET, TURN LEFT TO KIRKLAND STREET, TURN RIGHT ENTER ALLEN STREET PROCEED STRAIGHT, TURN RIGHT TO N1 PASS LADYSMITH INTO N3 DROP OFF HARRISMITH AND STRAIGHT, TURN RIGHT TO N11 PASS LADYSMITH INTO N3 DROP OFF HARRISMITH AND PROCEED TO QWAQWA TAXI RANK AND RETURN WITH PASSENGERS VIA SAME ROUTE.
12.13	2202BQ81005G10055709 - NEWCASTLE TO ERMELO. FROM NEWCASTLE TAXI RANK LEFT KIRKLAND LEFT ALLEN INTO N11 ERMELO TAXI RANK AND RETURN. NO LOADING AND OFFLOADING ALONG N11
	UNTIL ERMELO TAXI TANK AND RETURN.
12.14	220BG82202BQ10192394 - MDAKANE TO NEWCASTLE.
	FROM MDAKANE TAXI RANK JOIN ROAD P272, ANNADALE MINE, ROOI POINT FARM, SHARPSTONE LAKE, KALVLAKTE, MBABANE, EMOYENI, NTENDEKA, HAALBOOM, JOIN P296 NINE MILES JOIN P283, CAVAN FARM, KWAMATHUKUZA JOIN N1VIA EMMASOTSHENI ENTER ALLEN ST, TURN LEFT KIRKLAND STREET, TURN RIGHT VOORTREKKER ST, TURN LEFT TERMINUS ST ENTER APPROVED NEWCASTLE TAXI RANK AND RETURN. RESTRICTION NO RESTRICTION TO AND FROM. OFFLOADING AND LOADING AT ALL POINTS.



LGKZNG07-2022-MAY

REGION: ALL

	Province of Kwazulu-Natai				
1)	Application Number: APP0140332	2)	Gazette Number: LGKZNG07-2022-MAY		
3)	Applicant: TC NDLOVU ID NO. 6203300295080 Association: DALTON TAXI ASSOCIATION (PMB)	4)	Applicant Address: 8749 CINDERELLA PARK PIETERMARITZBURG 3201		
5)	Existing Licence Holder: BA NDLOVU ID NO. 5905155809085	6)	Existing Licence Holder Address: P O BOX 646 DALTON PIETERMARITZBURG 3233		
7)	Type of application: DECEASED TRANSFER	8)	Operating Licence Number: LGKZN0403001875		
9)	Vehicle Type: MINIBUS	10)	1 X 15 (SEATED) + 0 (STANDING)		
11)	Region: UMGUNGUNDLOVU				
12.1	2100H321004R10049464 - DALTON TO DURBAN				
	INBOUND: FROM DALTON RANK NO.1 (KPX0051) VIA P503, P63, P OUTBOUND: FROM DURBAN VIA N3, OHRTMANN, GREYTOWN, M				
12.2	2100M92100H310049466 - WARTBURG TO DALTON				
	INBOUND: FROM WARTBURG RANK NO.1 - MR25 (KPX0054) VIA M OUTBOUND: FROM DALTON RANK NO.1 (KPX0054) VIA P503, P63,				
12.3	22068T2100H300049467 - NEW HANOVER TO PIETERMARITZBURG				
	INBOUND: FROM NEW HANOVER RANK - MR6 (KPX0050) VIA MR6, GREYTOWN, CHURCH, OLD MARKET, TO LONGMARKET STREET RANK NO.4 ADJACENT CAPITAL CENTRE CAR PARK (KPC0083).				
	OUTBOUND FROM: LONGMARKET STREET RANK NO.4 ADJACENT CAPITAL CENTRE CAR PARK (KP0083) VIA: LONGMARKET, EAST, CHURCH, GREYTOWN, MR6 TO (DESTINATION): NEW HANOVER RANK MR6 (KPX0050).				
12.4	2100H32202C710049468 - NEW HANOVER TO GREYTOWN				
	INBOUND: FROM NEW HANOVER RANK MR6 (KPX0060) VIA MR6 TO OUTBOUND: FROM GREYTOWN VIA MR6 TO NEW HANOVER RAN				
12.5	2100H32100H300049469 - NEW HANOVER TO DALTON				
	INBOUND: FROM NEW HANOVER RANK- MR6 (KPX0050) VIA MR6, OUTBOUND: FROM DALTON RANK NO.1 (KPX0050) VIA: P156, MR				
12.6	2100M92202KP00049473 - WARTBURG TO NEW HANOVER				
	INBOUND: FROM WARTBURG RANK NO. 1 MR25 (KPX0054) VIA P154, MR5 TO NEW HANOVER RANK MR6 (KPX00050). OUTBOUND: FROM NEW HANOVER RANK MR6 (KPX0054) VIA MR6, P154 TO WARTBURG RANK NO.1 - MR25 (KPX0054).				
12.7	238O0Y2100H300049462 - DALTON TO PIETERMARITZBURG				
	INBOUND FROM: DALTON – RANK NO.1 (KPX0051) VIA P503, P36, MR52, P424, MR6, GREYTOWN, CHURCH, OLD MARKET TO LONGMARKET - ADJACEN CAPITAL CENTRE CAR PARK RANK NO.4, (KPC0083). OUTBOUND: FROM LONGMARKET STREET - ADJACENT CAPITAL CENTRE CAR PARK NO.4 (KPC0083), VIA LONGMARKET, EAST, CHURCH, GREYTOWN MR6, P424, MR25, P36, P503 TO DALTON RANK NO.4 (KPX0051).				
12.8	2100H32202C710049463 - DALTON TO GREYTOWN				
	INBOUND: FROM GREYTOWN AND JOHANNESBURG VIA P342, P159, MR6, (GREYTOWN - P12, P294, N3) TO GREYTOWN AND JOHANNESBURG. OUTBOUND: FROM GREYTOWN AND JOHANNESBURG VIA (N3, P294, P12 – GREYTOWN) MR6, P159, P342 TO DALTON (KPX0051).				
12.9	2100H321004R10049465 - DALTON TO TONGAAT				
	INBOUND: FROM DALTON RANK NO.1 (KPX0051) VIA P581, P156, P OUTBOUND: FROM TONGAAT VIA (P2-2), MR25, P181 TO DALTON				
12.10	2100H32100H300049470 - NJENGABANTU TO DALTON				

INBOUND: FROM NJENGABANTU VIA P278, P158, P156 TO DALTON RANK NO.1 (KPX0051). OUTBOUND: FROM DALTON RANK NO.1 (KPX0051) VIA P156, P158, P278 TO NJENGABANTU (KPX0080).



LGKZNG07-2022-MAY

REGION: ALL

1) Application Number: APP0140335

Applicant: CN MIYA ID NO. 6212100543086

3)

Association: ESTCOURT DISTRICT TAXI ASSOCIATION

5) Existing Licence Holder: NOT APPLICABLE

ID NO. NOT APPLICABLE

7) Type of application: NEW OPERATING LICENCE

9) Vehicle Type: MINIBUS

11) Region: UTHUKELA

2) Gazette Number: LGKZNG07-2022-MAY

4) Applicant Address: P.O. BOX 317 COLENSO KWA-ZULU NATAL 3360

6) Existing Licence Holder Address:

NOT APPLICABLE

8) Operating Licence Number: LGKZN0303000738

10) 1 X 15 (SEATED) + 0 (STANDING)

12.1 2202EN2202ER10050185 - ESTCOURT TO BERGVILLE

2202EN/202EN/200

12.2 2202EY2202DH00050188 - COLENSO TO LADYSMITH

FROM APPROVED TAXI RANK IN COLENSO STREET, ST GEORGE STREET, TURN LEFT INTO R03, TURN RIGHT TO PIETER'S ROAD, AND PROCEED INTO LADYSMITH, TURN LEFT IN HELPMEKAAR ROAD, AND TURN LEFT INTO NEWCASTLE ROAD, INTO LYELL STREET INTO THE APPROVED TAXI RANK IN LYELL STREET, LADYSMITH OFFLOADING AND RETURN ALONG THE FORWARD ROUTE IN REVERSE.

12.3 2202EN2207XJ10050190 - ESCOURT TO EMPANGENI.

FROM APPROVED TAXI RANK IN ESCOURT IN ALEXANDRA STREET, TURN RIGHT INTO HARDING STREET, LEFT INTO ALBERT STREET, TURN RIGHT INTO DRUMMOND ROAD, LEFT INTO R103 AND LEFT INTO R622, PROCEED TOWARD MOOIRIVER, TURN LEFT INTO R74, PASS THROUGH GREYTOWN, BYPASS KRANSKOP, BYPASS SIZABANTU MAPHUMULO, PASSING THROUGH STANGER DIRECT AND TURN LEFT INTO R02, BYPASSING UTHUKELA, MANDINI, GINGINDLOVU AND TURN RIGHT INTO R66, TO EMPANGENI, LEFT INTO TURNER ROAD, INTO EMPANGENI RAIL TAXI RANK, OFFLOADING AND TURN INTO MAIN ROAD (R34), TO OK TAXI RANK, OFFLOADING AND RETURN TO MAIN ROAD, INTO EMPANGENI TAXI RANK ON MAIN ROAD AND RETURN ALONG FORWARD ROUTE IN REVERSE.

12.4 2202EN2209R310050192 - ESCOURT TO VRYHEID

FROM APPROVED TAXI RANK IN ALEXANDRA STREET, LEFT INTO HARDING STREET, INTO R4 TO COLENSO, INTO R103, INTO N11 PASSING THROUGH LADYSMITH, INTO R602, TO DUNDEE OFFLOADING, DRIVING ALONG INTO R33, TO VRYHEID TAXI RANK DIRECT, OFFLOADING, AND LOADING AND RETURN ALONG THE FORWARD ROUTE IN REVERSE.

12.5 2202EN2207XJ10050191 - ESTCOURT TO EMPANGENI

12202EN2207XJ10050191 - ESTCOURT TO EMPANGENI FROM APPROVED TAXI RANK IN ESCOURT IN ALEXANDRA STREET, TURN RIGHT INTO HARDING STREET, LEFT INTO ALBERT STREET, TURN RIGHT INTO DRUMMOND ROAD, LEFT INTO R103 AND LEFT INTO R622, PROCEED TOWARD MOOIRIVER, TURN LEFT INTO R74, PASS THROUGH GREYTOWN, BYPASS KRANSKOP, BYPASS SIZABANTU MAPHUMULO, PASSING THROUGH STANGER DIRECT AND TURN LEFT INTO R02, BYPASSING UTHUKELA, MANDINI, GINGINDLOVU AND TURN RIGHT INTO R66, TO EMPANGENI, LEFT INTO TURNER ROAD, INTO EMPANGENI RAIL TAXI RANK, OFFLOADING AN TURN INTO MAIN ROAD (R34), TO OK TAXI RANK, OFFLOADING AND RETURN ALONG FORWARD ROUTE IN REVERSE.



LGKZNG07-2022-MAY

REGION: ALL

1)	Application Number: APP0140336	2)	Gazette Number: LGKZNG07-2022-MAY	
3)	Applicant: MR THWALA ID NO. 5208235384082 Association: WAAIHOEK TAXI ASSOCIATION	4)	Applicant Address: OPPOSITE MABHEKAZI SCHOOL LADYSMITH KWAZULU-NATAL	
5)	Existing Licence Holder: NOT APPLICABLE ID NO. NOT APPLICABLE	6)	3370 Existing Licence Holder Address: NOT APPLICABLE	
7)	Type of application: NEW OPERATING LICENCE	8)	Operating Licence Number: LGKZN0303000447	
9)	Vehicle Type: MINIBUS	10)	1 X 15 (SEATED) + 0 (STANDING)	
11)	Region: UTHUKELA			
12.1	2207DB2202DH10055741 - EKUVUKENI TO LADYSMITH			
	FROM EKUVUKENI, TO WAAIHOEK, NOQHAZA, FITTY PARK TO HELP TO PLAZA RANK (DROP OFF), AND BACK TO LYLLE STREET, TO ILLIN	PMEKAAR ROAD NG STREET TAX), STRAIGHT TO CRAWSHAW STREET TO LYLLE STREET, TURN LEF II RANK AND RETURN ALONG THE SAME ROUTE.	
12.2	2202DH2202DH00055744 - WAAIHOEK TO LADYSMITH			
	FROM WAAIHOEK NOQHAZA, TO HELPMEKAAR ROAD N11, CRAWSHAW, LYLLE STREET, TURN TO PLAZA TAXI RANK (DROP OFF ONLY), BACK TO LYLL STREET, TO ILLING ROAD TAXI RANK AND RETURN ALONG THE SAME ROUTE.			
	ALTERNATIVE :FROM WAAIHOEK NOQHAZA, TO HELPMEKAAR, TO S STREET INTO C.F.C.C, BACK TO HYDE STREET AND FAIRDOUGH STI TURN RIGHT TO MURCHISON STREET, TURN LEFT TO ALEXANDRA S HOSPITAL BACK TO ILLING ROAD TAXI RANK AND RETURN ALONG T	REET , LEFT TO STREET AND CF	EGERTON STREET, RIGHT DIAMANA STREET, CONVENT STREET ROSS MURCHISON TO PORT ROAD, LEFT TO BATTERY STREET , TO	
12.3	2202DH2202DH00055746 - CHARTER SERVICE			
	FROM WAAIHOEK TAXI RANK TO POINT WITHIN THE PROVINCE OF K NO PICKING UP OR SETTING DOWN OF PASSENGERS EN ROUTE	KZN ONLY.		
12.4	2202DH2202DH00055740 - UITVAL TO LADYSMITH			

ALTERNATIVE: FROM UITVAL TAXI RANK, ESAMBANENI 1861, DOUGLAS MAWENI HIGH SCHOOL, EZIHLABATHINI, TURN LEFT TO HELPMEKAAR ROAD, SGWEJE SECONDARY SCHOOL BACK TO HELPMEKAAR ROAD, TURN LEFT TO SOMSHOEK, SPANDITHON, BACK TO HELPMEKAAR ROAD, TO EKUNUKENI, TO WAAIHOEK NOQHAZA, FITTY PARK, BACK TO HELPMEKAAR ROAD, STEDVILLE (DROP OFF), STRAIGHT TO CRAWSHAW STREET TO LYLLE STREET AND TURN TO PLAZA TAXI RANK (DROP OFF ONLY) BACK TO LYLLE STREET TO ILLINGS ROAD TACXI RANK AND RETURN.



I GKZNG07-2022-MAY

REGION: ALL

Application Number: APP0140339

3) Applicant: SE MDLALOSE ID NO. 8105145711080

Association: UMLAZI A B C AND W TAXI OWNERS ASSOCIATION

Existing Licence Holder: NOT APPLICABLE 5) ID NO. NOT APPLICABLE

Type of application: NEW OPERATING LICENCE Vehicle Type: MINIBUS

Region: NINGIZMU 2 11)

Gazette Number: LGKZNG07-2022-MAY 2)

Applicant Address: 4) 6 MANNING PLACE **PINETOWN** 3610

Existing Licence Holder Address: 6) NOT APPLICABLE

8) Operating Licence Number: NOTAVAILABLE

10) 1 X 15 (SEATED) + 0 (STANDING)

12.1

21004R2202IR00049310 - DURBAN TO UMLAZI (A,B,C & W)
FROM THE TAXI RANK ON RUSSELL STREET, ALONG RUSSELL STREET, LEFT INTO LEOPOLD STREET, INTO MARKET ROAD, INTO CHIEF ALBERT
LUTHULI FREEWAY (M4), INTO MANGOSUTHU HIGHWAY (M30) OFF RAMP, INTO MANGOSUTHU HIGHWAY, RIGHT INTO SOLOMON MAHLANGU ROAD, AND PROCEED ALONG ANY OF ROUTES (1) OR (2) IN REVERSE TO THE STARTING POINT.

EZINMBUZINI TO UMLAZI (A, B, C & W)

FROM EZIMBUZINI TAXI RANK, RIGHT INTO PRINCE MCWAYIZENI ROAD, INTO SIBUSISO MADAKANE ROAD, LEFT INTO MANGOSUTHU HIGHWAY, RIGHT INTO SOLOMON MAHLANGU ROAD, LEFT INTO VENIYENI ROAD AND PROCEED ALONG ROUTES (1) OR (2) TO THE STARTING POINT.

12.2

2202IR21004R00049309 - EMAWELENI TO DURBAN METRO FROM EMAWELENI TAXI RANK ALONG ANY OF THE ROUTES TO MANGOSUTHU HIGHWAY, ALONG MANGOSUTHU HIGHAY, INTO R02, LEFT INTO HIMALAYAS ROAD OFF RAMP, RIGHT INTO HIMALAYAS ROAD, LEFT INTO CHIEF ALBERT LUTHULI FREEWAY (M), RIGHT INTO WEST STREET, RIGHT INTO POINT ROAD, RIGHT INTO BAY TERRACE, RIGHT INTO SHEPSTONE ROAD, LEFT INTO PINE STREET, INTO RUSSELL STREET, AND PROCEED TO THE RANK IN RUSSELL STREET

THE RANK IN RUSSELL STREET FROM EASH ALONG ANY OF THE ROUTES INTO AND ALONG MANGOSUTHU HIGHWAY, LEFT INTO PRINCE MSHIYENI HOSPITAL ANI RETURN, TURNING RIGHT INTO MANGOSUTHU HIGHWAY, LEFT INTO SIBUSISO MDAKANE ROAD, INTO PRINCE MCWAYIZENI ROAD, PROCEED TO EZIMBUZINI TAXI RANK AND RETURN TO EMAWBELWENI TAXI RANK ALONG THE SAME ROUTE IN REVERSE 4. RETURN JOURNEY: DURBAN TO UMLAZI (A,B,C & W) "FROM THE TAXI RANK ON RUSSELL STREET, ALONG RUSSELL STREET, LEFT INTO LEOPOLD STREET, INTO MARKET ROAD, INTO CHIEF ALBERT LUTHULI FREEWAY (MB), INTO MANGOSUTHU HIGHWAY (MB) OFF RAMP, INTO MANGOSUTHU HIGHWAY, RIGHT INTO SOLOMON MAHLANGU ROAD, AND PROCEED ALONG ANY OF ROUTES IN REVERSE TO THE STARTING POINT. FROM EZIMBUZINI TAXI RANK, RIGHT INTO PRINCE MCWAYIZENI ROAD, INTO SIBUSISO MADAKANE ROAD, LEFT INTO MANGOSUTHU HIGHWAY, RIGHT INTO SOLOMON MAHLANGU ROAD, LEFT INTO VENIYENI ROAD AND PROCEED ALONG ROUTES (1) OR (2) TO THE STARTING POINT.

12.3 2202IR2202IR00049311 - CONDITIONS:

1. PASSENGERS MAY BE PICKED UP AND/OR SET DOWN ONLY AT DESIGNATED TAXI RANK OR TAXI STOP, WHICH SHALL EXCLUDE BUS STOPS.

2. ON THE INBOUND TRIP TO DURBAN, NO PASSENGERS MAY BE PICKED UP EN ROUTE FROM ENTERING (M4) CHIEF ALBERT LUTHULI FREEWAY UNTIL REACHING RUSSELL STREET TAXI RANK

3. ON THE RETURN TRIP TO UMLAZI, NO PASSENGERS MAY BE SET DOWN UNTIL REACHING MANGOSUTHU HIGHWAY.

4. ENTRY OR RANKING ON PRIVATE PROPERTY IS NOT PERMITTED WITHOUT WRITTEN PERMISSION OF THE LANDLORD, A COPY OF WHICH MUST BE

ACT 22 OF 2000, THE PICKING UP OR SETTING DOWN OF PASSENGERS ON SUCH ROUTE IS NOT PERMITTED. A COPY OF SUCH AGREEMENT MUST BE SUPPLIED TO THE BOARD. 5. WITHOUT HAVING ENTERED INTO AN AGREEMENT WITH OTHER OPERATORS ON A COMMON ROUTE, AS CONTEMPLATED BY SECTION 88(2)(B) OF

6. AT RANKS, WHETHER ON – STREET OR OFF – STREET, ONLY THE TAXIS THAT CAN BE ACCOMODATED IN THE DEMARCATED AREA MAY OCCUPY THE RANK, EXCESS VEHICLES MUST HOLD ELSEWHERE AT DESIGNATED HOLDING AREAS.

7. RANK PERMITS OR LETTERS OF AUTHORITY MUST BE PRODUCED IN RESPECT OF ALL RANKS IN MUNICIPAL AREAS, IN PARTICULAR MAJOR TOWN: AND CITIES AND IN PARTICULAR INTER-PROVINCIAL DESTINATIONS.

8. THE ALLOCATION OF ANY ROUTE OR PORTION OF A ROUTE IS SUBJECT TO THE CONDITION THAT IT HAS BEEN APPROVED AND ALLOCATED IN GOOD FAITH AND THAT SUCH ROUTE WILL BE INVALID SHOULD IT TRANSPIRE THAT THE ROUTE OR PORTION THEREOF WILL, OR HAS CAUSED CONFLICT DUE TO IT HAVING BEEN APPROVED BASED ON INCORRECT OR FALSE INFORMATION SUPPLIED TO THE BOARD OR AS A RESULT OF AN ERROR. IN SUCH INSTANCE THE OPERATING LICENCE MUST BE RETURNED TO THE BOARD FOR CORRECTION.

9. THE VEHICLE MUST BE COVERED BY MOTOR VEHICLE INSURANCE AS WELL AS PERSONAL LIABILITY INSURANCE

2202IR238Z2U00049308 - EMAWELENI TO MANGOSUTHU HIGHWAY FROM EMAWELWENI TAXI RANK (ON ROAD2003) ALONG ROAD 2003, LEFT INTO VENIYENI ROAD, RIGHT INTO ROAD NO.403 AND RETURN, RIGHT INTO SOLOMON MAHLANGU, LEFT INTO MANGOSUTHU HIGHWAY. 12.4

12.5

2202IR238ZQM00049307 - UMLAZI TO MANGOSUTHU HIGHWAY FROM EMAWELENI TAXI RANK (ON ROAD 2003), ALONG ROAD 2003, RIGHT INTO BLESSING MABASO ROAD, RIGHT INTO ROAD 336, RIGHT INTO ROAD NO.304, RIGHT INTO VENIYENI, RIGHT INTO SOLOMON MAHLANGU, LEFT INTO MANGOSUTHU HIGHWAY.

12.6 220BG52206LS00192231 - EMAWELENI - DURBAN

FROM EMAWELENI TAXI RANK ON ROAD 203 ALONG ROAD 203, RIGHT INTO BLESSING MABASO ROAD, RIGHT INTO ROAD 336, RIGHT INTO ROAD 304, INTO VEN YENI, RIGHT INTO SOLOM MAHLANGU, LEFT INTO MANGOSUTHU HIGHWAY ALONG MANGOSUTHU HIGH WAY INTO RO2, LEFT INTO HIMALAYA ROAD OFF RAMP, RIGHT INTO HIMALAYA ROAD, LEFT INTO CHIEF ALBERT LUTHULI HIGHWAY (M), RIGHT INTO WEST STREET, RIGHT POINT ROAD, RIGHT INTO BAY TERRISE, RIGHT INTO SHEPSTONE ROAD, LEFT INTO PINE STREET, INTO RUSSELL STREET AND PROCEED TO RUSSELL STREET, RETURN AS FELLOW FROM TAXI RANK RUSSELL ALONG RUSSELLS STREET, LET INTO LEPORD STREET INTO MARKET ROAD, INTO CHIEF ALBERT LUTHULI FREEWAY (M4) OFF RAMP INTO MANGOSUTHU HIGH WAY, RIGHT INTO SOLOMON MAHLANGU ROAD, INTO VEN YENI INTO ROAD304, ROAD 336, INTO BLESSING MABASO ROAD INTO ROAD 203 EMAWELENI TAXI RANK.

12.7 220BG5220BG600192232 - FMAWELENI - FZIMBUZINI

FROM EMAWELENI TAXI RANK ON ROAD 203 ALONG ROAD 203, LEFT INTO VEN YENI ROAD, RIGHT INTO ROAD 403 AND RETURN, RIGHT INTO SOLOMON MAHALANGU, LEFT INTO MANGOSUTHU HIGHWAY ALONG MANGOSUTHU HIGHWAY, LEFT INTO PRINCE MSHIYENI HOSPITAL AND RETURN TURNING RIGHT INTO MANGOUSUTHU HIGHWAY, LEFT INTO SIBUSISO MDAKANE ROAD INTO PRINCE MCWAYIZENI ROAD, PROCEED TO EZIMBUZINI AND RETURN TO EMAWELENI TAXI RANK ALONG THE SAME ROUTE IN REVERSE.



LGKZNG07-2022-MAY

REGION: ALL

Application Number: APP0140341

3) Applicant: SE MDLALOSE ID NO. 8105145711080

Association: UMLAZI A B C AND W TAXI OWNERS ASSOCIATION

Existing Licence Holder: NOT APPLICABLE 5) ID NO. NOT APPLICABLE

Type of application: NEW OPERATING LICENCE

Vehicle Type: MINIBUS

Region: NINGIZMU 2 11)

Gazette Number: LGKZNG07-2022-MAY 2)

Applicant Address: 4) 6 MANNING ROAD **COWIES HILL** 3610

Existing Licence Holder Address: 6)

NOT APPLICABLE

8) Operating Licence Number: NOTAVAILABLE

10) 1 X 15 (SEATED) + 0 (STANDING)

12.1

21004R2202IR00049310 - DURBAN TO UMLAZI (A,B,C & W)
FROM THE TAXI RANK ON RUSSELL STREET, ALONG RUSSELL STREET, LEFT INTO LEOPOLD STREET, INTO MARKET ROAD, INTO CHIEF ALBERT
LUTHULI FREEWAY (M4), INTO MANGOSUTHU HIGHWAY (M30) OFF RAMP, INTO MANGOSUTHU HIGHWAY, RIGHT INTO SOLOMON MAHLANGU ROAD, AND PROCEED ALONG ANY OF ROUTES (1) OR (2) IN REVERSE TO THE STARTING POINT.

EZINMBUZINI TO UMLAZI (A, B, C & W)

FROM EZIMBUZINI TAXI RANK, RIGHT INTO PRINCE MCWAYIZENI ROAD, INTO SIBUSISO MADAKANE ROAD, LEFT INTO MANGOSUTHU HIGHWAY, RIGHT INTO SOLOMON MAHLANGU ROAD, LEFT INTO VENIYENI ROAD AND PROCEED ALONG ROUTES (1) OR (2) TO THE STARTING POINT.

12.2

2202IR21004R00049309 - EMAWELENI TO DURBAN METRO
FROM EMAWELENI TAXI RANK ALONG ANY OF THE ROUTES TO MANGOSUTHU HIGHWAY, ALONG MANGOSUTHU HIGHAY, INTO 1702, LEFT INTO
HIMALAYAS ROAD OFF RAMP, RIGHT INTO HIMALAYAS ROAD, LEFT INTO CHIEF ALBERT LUTHULI FREEWAY (1701), RIGHT INTO WEST STREET, RIGHT
INTO POINT ROAD, RIGHT INTO BAY TERRACE, RIGHT INTO SHEPSTONE ROAD, LEFT INTO PINE STREET, INTO RUSSELL STREET, AND PROCEED TO
THE RANK IN RUSSELL STREET

THE RANK IN RUSSELL STREET FROM EASH ALONG ANY OF THE ROUTES INTO AND ALONG MANGOSUTHU HIGHWAY, LEFT INTO PRINCE MSHIYENI HOSPITAL ANI RETURN, TURNING RIGHT INTO MANGOSUTHU HIGHWAY, LEFT INTO SIBUSISO MDAKANE ROAD, INTO PRINCE MCWAYIZENI ROAD, PROCEED TO EZIMBUZINI TAXI RANK AND RETURN TO EMAWBELWENI TAXI RANK ALONG THE SAME ROUTE IN REVERSE 4. RETURN JOURNEY: DURBAN TO UMLAZI (A,B,C & W) "FROM THE TAXI RANK ON RUSSELL STREET, ALONG RUSSELL STREET, LEFT INTO LEOPOLD STREET, INTO MARKET ROAD, INTO CHIEF ALBERT LUTHULI FREEWAY (MB), INTO MANGOSUTHU HIGHWAY (MB) OFF RAMP, INTO MANGOSUTHU HIGHWAY, RIGHT INTO SOLOMON MAHLANGU ROAD, AND PROCEED ALONG ANY OF ROUTES IN REVERSE TO THE STARTING POINT. FROM EZIMBUZINI TAXI RANK, RIGHT INTO PRINCE MCWAYIZENI ROAD, INTO SIBUSISO MADAKANE ROAD, LEFT INTO MANGOSUTHU HIGHWAY, RIGHT INTO SOLOMON MAHLANGU ROAD, LEFT INTO VENIYENI ROAD AND PROCEED ALONG ROUTES (1) OR (2) TO THE STARTING POINT.

12.3 2202IR2202IR00049311 - CONDITIONS:

1. PASSENGERS MAY BE PICKED UP AND/OR SET DOWN ONLY AT DESIGNATED TAXI RANK OR TAXI STOP, WHICH SHALL EXCLUDE BUS STOPS.

2. ON THE INBOUND TRIP TO DURBAN, NO PASSENGERS MAY BE PICKED UP EN ROUTE FROM ENTERING (M4) CHIEF ALBERT LUTHULI FREEWAY UNTIL REACHING RUSSELL STREET TAXI RANK

3. ON THE RETURN TRIP TO UMLAZI, NO PASSENGERS MAY BE SET DOWN UNTIL REACHING MANGOSUTHU HIGHWAY.

4. ENTRY OR RANKING ON PRIVATE PROPERTY IS NOT PERMITTED WITHOUT WRITTEN PERMISSION OF THE LANDLORD, A COPY OF WHICH MUST BE

ACT 22 OF 2000, THE PICKING UP OR SETTING DOWN OF PASSENGERS ON SUCH ROUTE IS NOT PERMITTED. A COPY OF SUCH AGREEMENT MUST BE SUPPLIED TO THE BOARD. 5. WITHOUT HAVING ENTERED INTO AN AGREEMENT WITH OTHER OPERATORS ON A COMMON ROUTE, AS CONTEMPLATED BY SECTION 88(2)(B) OF

6. AT RANKS, WHETHER ON – STREET OR OFF – STREET, ONLY THE TAXIS THAT CAN BE ACCOMODATED IN THE DEMARCATED AREA MAY OCCUPY THE RANK, EXCESS VEHICLES MUST HOLD ELSEWHERE AT DESIGNATED HOLDING AREAS.

7. RANK PERMITS OR LETTERS OF AUTHORITY MUST BE PRODUCED IN RESPECT OF ALL RANKS IN MUNICIPAL AREAS, IN PARTICULAR MAJOR TOWN: AND CITIES AND IN PARTICULAR INTER-PROVINCIAL DESTINATIONS.

8. THE ALLOCATION OF ANY ROUTE OR PORTION OF A ROUTE IS SUBJECT TO THE CONDITION THAT IT HAS BEEN APPROVED AND ALLOCATED IN GOOD FAITH AND THAT SUCH ROUTE WILL BE INVALID SHOULD IT TRANSPIRE THAT THE ROUTE OR PORTION THEREOF WILL, OR HAS CAUSED CONFLICT DUE TO IT HAVING BEEN APPROVED BASED ON INCORRECT OR FALSE INFORMATION SUPPLIED TO THE BOARD OR AS A RESULT OF AN ERROR. IN SUCH INSTANCE THE OPERATING LICENCE MUST BE RETURNED TO THE BOARD FOR CORRECTION.

9. THE VEHICLE MUST BE COVERED BY MOTOR VEHICLE INSURANCE AS WELL AS PERSONAL LIABILITY INSURANCE

2202IR238Z2U00049308 - EMAWELENI TO MANGOSUTHU HIGHWAY FROM EMAWELWENI TAXI RANK (ON ROAD2003) ALONG ROAD 2003, LEFT INTO VENIYENI ROAD, RIGHT INTO ROAD NO.403 AND RETURN, RIGHT INTO SOLOMON MAHLANGU, LEFT INTO MANGOSUTHU HIGHWAY. 12.4

12.5

2202IR238ZQM00049307 - UMLAZI TO MANGOSUTHU HIGHWAY FROM EMAWELENI TAXI RANK (ON ROAD 2003), ALONG ROAD 2003, RIGHT INTO BLESSING MABASO ROAD, RIGHT INTO ROAD 336, RIGHT INTO ROAD NO.304, RIGHT INTO VENIYENI, RIGHT INTO SOLOMON MAHLANGU, LEFT INTO MANGOSUTHU HIGHWAY.

12.6 220BG52206LS00192231 - EMAWELENI - DURBAN

FROM EMAWELENI TAXI RANK ON ROAD 203 ALONG ROAD 203, RIGHT INTO BLESSING MABASO ROAD, RIGHT INTO ROAD 336, RIGHT INTO ROAD 304, INTO VEN YENI, RIGHT INTO SOLOM MAHLANGU, LEFT INTO MANGOSUTHU HIGHWAY ALONG MANGOSUTHU HIGH WAY INTO RO2, LEFT INTO HIMALAYA ROAD OFF RAMP, RIGHT INTO HIMALAYA ROAD, LEFT INTO CHIEF ALBERT LUTHULI HIGHWAY (M), RIGHT INTO WEST STREET, RIGHT POINT ROAD, RIGHT INTO BAY TERRISE, RIGHT INTO SHEPSTONE ROAD, LEFT INTO PINE STREET, INTO RUSSELL STREET AND PROCEED TO RUSSELL STREET, RETURN AS FELLOW FROM TAXI RANK RUSSELL ALONG RUSSELLS STREET, LET INTO LEPORD STREET INTO MARKET ROAD, INTO CHIEF ALBERT LUTHULI FREEWAY (M4) OFF RAMP INTO MANGOSUTHU HIGH WAY, RIGHT INTO SOLOMON MAHLANGU ROAD, INTO VEN YENI INTO ROAD304, ROAD 336, INTO BLESSING MABASO ROAD INTO ROAD 203 EMAWELENI TAXI RANK.

12.7 220BG5220BG600192232 - FMAWELENI - FZIMBUZINI

FROM EMAWELENI TAXI RANK ON ROAD 203 ALONG ROAD 203, LEFT INTO VEN YENI ROAD, RIGHT INTO ROAD 403 AND RETURN, RIGHT INTO SOLOMON MAHALANGU, LEFT INTO MANGOSUTHU HIGHWAY ALONG MANGOSUTHU HIGHWAY, LEFT INTO PRINCE MSHIYENI HOSPITAL AND RETURN TURNING RIGHT INTO MANGOUSUTHU HIGHWAY, LEFT INTO SIBUSISO MDAKANE ROAD INTO PRINCE MCWAYIZENI ROAD, PROCEED TO EZIMBUZINI AND RETURN TO EMAWELENI TAXI RANK ALONG THE SAME ROUTE IN REVERSE.



LGKZNG07-2022-MAY REGION: ALL

1)	Application Number: APP0140342	2)	Gazette Number: LGKZNG07-2022-MAY
3)	Applicant: MAKHATHI RONNIE MKHIZE ID NO. 5709105923081 Association: SIQALOKUHLE TAXI ASSOCIATION	4)	Applicant Address: 166 MURADENE ROAD NEWLANDS WEST DURBAN 4037
5)	Existing Licence Holder: NOT APPLICABLE ID NO. NOT APPLICABLE	6)	Existing Licence Holder Address: NOT APPLICABLE
7)	Type of application: NEW OPERATING LICENCE	8)	Operating Licence Number: LKNKZN0155185
9)	Vehicle Type: MINIBUS TAXI	10)	1 X 9-16 (SEATED) + 0 (STANDING)
11)	Region: ILEMBE		
12.1	2202H12202H100047528 - BHAMSHELA TO TONGAAT FROM TAXI RANK TO R614,PASS NSUZE POLICE STATION PICKING UP AND RIGHT INTO R102 PROCEED TO TONGAAT WITH MAIN ROAD, TURN RIGHT I		
12.2	2202H12202H100047532 - TONGAAT TO STANGER FROM TONGAAT TAXI RANK ON MARKET LANE, TURN LEFT INTO RI02 MAIN BALCOM STREET AND PROCEED TO STANGER TAXI RANK NEAR CHECKER THE SAME ROUTE.		
12.3	2202H12206U200047533 - TONGAAT TO VERULAM FROM TONGAAT TAXI RANK ON MARKET LANE TURN RIGHT TO RIO2 MAIN F STREET, LEFT INTO IRELAND STREET AND PROCEED TO THE TAXI RANK O THE SAME ROUTE.		
12.4	2202H12202H100047534 - TONGAAT TO WEWE FROM TONGAAT TAXI RANK ON MARKET LANE TURN LEFT TO RI02 MAIN RI FLYING LOTUS DEPOT, MAZIBUKO, MARY GREY, MSENGENI TO WEWE TAX	OAD, TUF II RANK, F	RN LEFT AT NOORDSBURG ROAD,R614,PASS NEWTOWN, SBHUDU, RETURN TO TONGAAT TAXI RANK ALONG THE SAME ROUTE.
12.5	2202H12202H100047539 - TONGAAT TO BALLITO FROM TONGAAT TAXI RANK ON MARKET LANE TURN LEFT TO THE MAIN RO BOYD HIGHWAY (MB) TURN RIGHT INTO BALLITO DRIVE (MB),LEFT INTO COI DRIEFONTEIN TAXI RANK ALONG COMPENSATION BEACH ROAD RIGHT INT MAIN ROAD TONGGAT, RIGHT INTO MARKET ROAD TO TONGAAT TAXI RAN	MPENSATO HAWK	TION BEACH ROAD TO DRIEFONTEIN TAXI RANK .FROM
12.6	2202H12202H100047541 - TONGAAT TO LA MERCY FROM TONGAAT TAXI RANK ON MARKET LANE TURN LEFT AT MAIN ROAD (AT DOLPHIN AVENUE, LEFT AT SOUTH BEACH ROAD TO RANK AT LA MERC		
12.7	2202H12202IL00047542 - TONGAAT CBD TO BELVERDERE FROM TONGAAT TAXI RANK TO BELVEDERE ON MARKET LANE TURN RIGHT INTO MAIN ROAD R102 TURN RIGHT INTO D	AHLJA R	OAD TO STATION AND PROCEED TO RANK.
12.8	2202H12202H100047544 - TONGAAT TO CHIBINI FROM TONGAAT TAXI RANK ON MARKET LANE TURN LEFT INTO RIO2 MAIN RANK TURN RIGHT PASS DEDA SCHOOL AND PROCEED TO THE CHIBINI TA		
12.9	2202H12100CV10047545 - TONGAAT TO MAPHUMULO FROM TONGAAT TAXI RANK ON MARKET LANE TO RI02 MAIN ROAD TURN L QINISANI HIGH SCHOOL PROCEED INTO CROSS THE BRIDGE PASS UMVOT THE SAME ROUTE.		
12.10	2202H12202LC00047547 - TONGAAT TO PINETOWN FROM TONGAAT TAXI RANK ON MARKET LANE TURN INTO RI02 MAIN ROAL M13 JS MRWICK HIGHWAY TAKE OLD MAIN ROAD OFF-RAMP RIGHT INTO C RETURN ALONG THE SAME ROUTE.		
12.11	2202H121005B10047549 - TONGAAT AT EMPANGENI TONGAAT TAXI RANK TO EMPANGENI TONGAAT TAXI RANK ON MARKET LANE TURN LEFT INTO RI02 MAIN ROAD THE EMPANGENI TAXI RANK NEAR BOXER SUPERMARKET AND RETURN AI		
12.12	2202H12202H100047551 - CHIBINI TO TONGAAT FROM CHIBINI TAXI RANK PASS QALAKAHLE HIGH SCHOOL VIA NAMBITHAI PROCEEDING WITH R614 TO FAIRBREEZE TURN RIGHT TO R102 MAIN ROAI		
12.13	2202H12202H100047554 - BHAMSHELA TO KWA-MAPHUMULO FROM BHAMSHELA TAXI RANK ROAD R614 PASS NSUZE POLICE STATION L JUCTION AND TURN TOWARDS KWA-MAPHUMULO TAXI.	EFT TUR	EN TO QINISANI SCHOOL CROSS THE BRIDGE TO UMVOTI T
12.14	2202H12202H100047559 - CONDITIONS 1.PASSENGERS MAY BE PICKED UP AND/ OR SET DOWN ONLY AT DESIGN/ 2. ENTRY OR RANKING ON PRIVATE PROPERTY IS NOT PERMITTED WITHO MUST BE SUPPLIED TO THE BOARD. 3. WITHOUT HAVING ENTERED INTO AN AGREEMENT WITH OTHER OPERA' ACT22 OF 2000 THE PICKING UP OR SETTING DOWN OF PASSENGERS ON SUPPLIED TO THE BOARD. 4. AT RANKS WHETHER ON-STREET OR OFF-STREET ONLY THE TAXIS THA RANK. EXCESS VEHICLES MUST HOLD ELSEWHERE.	UT THE V TORS ON SUCH RC	WRITTEN PERMISSION OF THE LANDLORD, A COPY OF WHICH I A COMMON ROUTE AS CONTEMPLATED BY SECTION 8(2)(B) OF JUTE IS NOT PERMITTED. A COPY OF SUCH AGREEMENT MUST BE
12.15	2202H12202H100047562 - TONGAAT TO UMVOTI FROM TONGAAT TAXI RANK ON MARKET LANE TURN LEFT INTO R102 MAIN PASS QINISANI HIGH SCHOOL STRAIGHT AND CROSS THE BRIDGE PROCE	ROAD TU	JRN LEFT NOODSBURG ROAD R614 TURN RIGHT KWAMAZIBUKO MVOTI TAXI RANK RETURN ALONG THE SAME ROUTE.



LGKZNG07-2022-MAY

REGION: ALL

1)	Application Number: APP0140345	2)	Gazette Number: LGKZNG07-2022-MAY
3)	Applicant: MAKHATHI RONNIE MKHIZE ID NO. 5709105923081 Association: SIQALOKUHLE TAXI ASSOCIATION	4)	Applicant Address: 166 MURADENE ROAD NEWLANDS WEST DURBAN 4037
5)	Existing Licence Holder: NOT APPLICABLE ID NO. NOT APPLICABLE	6)	Existing Licence Holder Address: NOT APPLICABLE
7)	Type of application: NEW OPERATING LICENCE	8)	Operating Licence Number: LGKZN0903000142
9)	Vehicle Type: MIDIBUS	10)	1 X 17-35 (SEATED) + 0 (STANDING)
11)	Region: ILEMBE		
12.1	2202H12202H100047543 - TONGAAT CBD TO BHAMSHELA FROM TONGAAT TO BHAMSHELA ON MARKET LANE TURN LEFT AT ROBOT TO RI02 MAIN ROAD TURN LEFT	T R614 TAK	E NOORDSBURG ROAD AND PROCEED TO BHAMSHELA TAXI RANK
12.2	2202H12202H100047544 - TONGAAT TO CHIBINI FROM TONGAAT TAXI RANK ON MARKET LANE TURN LEFT INTO RI02 MAI RANK TURN RIGHT PASS DEDA SCHOOL AND PROCEED TO THE CHIBINI		
12.3	2202H12202LC00047547 - TONGAAT TO PINETOWN FROM TONGAAT TAXI RANK ON MARKET LANE TURN INTO RI02 MAIN RO. M13 JS MRWICK HIGHWAY TAKE OLD MAIN ROAD OFF-RAMP RIGHT INTO RETURN ALONG THE SAME ROUTE.		
12.4	2202H121005B10047549 - TONGAAT AT EMPANGENI TONGAAT TAXI RAINK TO EMPANGENI TONGAAT TAXI RAINK ON MARKET LANE TURN LEFT INTO RI02 MAIN ROA THE EMPANGENI TAXI RANK NEAR BOXER SUPERMARKET AND RETURN	D PASS GII ALONG TH	NGINDLOVU PASS FELIXTON TO R34 TURN LEFT AND PROCEED TO E SAME ROUTE.
12.5	2202H12202H100047554 - BHAMSHELA TO KWA-MAPHUMULO FROM BHAMSHELA TAXI RANK ROAD Rô14 PASS NSUZE POLICE STATION LEFT TURN TO QINISANI SCHOOL CROSS THE BRIDGE TO UMVOTI T JUCTION AND TURN TOWARDS KWA-MAPHUMULO TAXI.		
12.6	2202H12202H100047556 - BHAMSHELA TO DALTON FROM R614 ROAD PASS GLENSIDE FAWN LEAS STRAIGHT TO DALTON TAXI RANK AND RETURN ALONG THE SAME ROUTE. RANK RETURN ALONG THE SAME ROUTE.		
12.7	2202H12202H100047532 - TONGAAT TO STANGER FROM TONGAAT TAXI RANK ON MARKET LANE, TURN LEFT INTO RI02 MAIN ROAD, TURN LEFT INTO CHIEF ALBERT LUTHULI STREET, TURN RIGHT INTO BALCOM STREET AND PROCEED TO STANGER TAXI RANK NEAR CHECKERS SHOPPING CENTRE AND FROM STANGER TO TONGAAT TAXI RANK ALONG THE SAME ROUTE.		
12.8	2202H12206U200047533 - TONGAAT TO VERULAM FROM TONGAAT TAXI RANK ON MARKET LANE TURN RIGHT TO RI02 MAI STREET, LEFT INTO IRELAND STREET AND PROCEED TO THE TAXI RANK THE SAME ROUTE.		
12.9	2202H12202H100047534 - TONGAAT TO WEWE FROM TONGAAT TAXI RANK ON MARKET LANE TURN LEFT TO RI02 MAIN FLYING LOTUS DEPOT, MAZIBUKO, MARY GREY, MSENGENI TO WEWE TA	ROAD, TUF AXI RANK, F	RN LEFT AT NOORDSBURG ROAD,R614,PASS NEWTOWN, SBHUDU, RETURN TO TONGAAT TAXI RANK ALONG THE SAME ROUTE.
12.10	2202H12202H100047539 - TONGAAT TO BALLITO FROM TONGAAT TAXI RANK ON MARKET LANE TURN LEFT TO THE MAIN BOYD HIGHWAY (M4) TURN RIGHT INTO BALLITO DRIVE (M4),LEFT INTO C DRIEFONTEIN TAXI RANK ALONG COMPENSATION BEACH ROAD RIGHT II MAIN ROAD TONGGAT, RIGHT INTO MARKET ROAD TO TONGAAT TAXI R.	OMPENSAT NTO HAWK	TION BEACH ROAD TO DRIEFONTEIN TÀXI ŔANK .FROM
12.11	2202H12202H100047541 - TONGAAT TO LA MERCY FROM TONGAAT TAXI RANK ON MARKET LANE TURN LEFT AT MAIN ROAI AT DOLPHIN AVENUE, LEFT AT SOUTH BEACH ROAD TO RANK AT LA MER	D (R102) RIG RCY, RETUI	CHT AT WATSON HIGHWAY (M43)RIGHT AT GENAZZANO ROAD, LEFT RN ALONG THE SAME ROUTE.
12.12	2202H12100H310047546 - TONGAAT TO PIETERMARITZBURG FROM TONGAAT TAXI RANK ON MARKET LANE TURN RIGHT ONTO MAIN CHURCH STREET OFF- RAMP INTO PIETERMARITZBURG A LONG CHURCH TO PIETERMARITZ STREET TAXI RANK, LEFT INTO CHURCH STREET TO I	H STREET F	RIGHT INTO EAST STREET, LEFT INTO PIETERMARITZ STREET (M80)
12.13	2202H12202H100047559 - CONDITIONS 1.PASSENGERS MAY BE PICKED UP AND/ OR SET DOWN ONLY AT DESIG 2. ENTRY OR RANKING ON PRIVATE PROPERTY IS NOT PERMITTED WITH MUST BE SUPPLIED TO THE BOARD. 3. WITHOUT HAVING ENTERED INTO AN AGREEMENT WITH OTHER OPER ACT22 OF 2000 THE PICKING UP OR SETTING DOWN OF PASSENGERS OI SUPPLIED TO THE BOARD. 4. AT RANKS WHETHER ON-STREET OR OFF-STREET ONLY THE TAXIS TH RANK. EXCESS VEHICLES MUST HOLD ELSEWHERE.	HOUT THE V RATORS ON N SUCH RO	VRITTEN PERMISSION OF THE LANDLORD, A COPY OF WHICH A COMMON ROUTE AS CONTEMPLATED BY SECTION88(2)(B) OF JUTE IS NOT PERMITTED. A COPY OF SUCH AGREEMENT MUST BE
12.14	2202H12202H100047562 - TONGAAT TO UMVOTI FROM TONGAAT TAXI RANK ON MARKET LANE TURN LEFT INTO RI02 MAI PASS QINISANI HIGH SCHOOL STRAIGHT AND CROSS THE BRIDGE PROC		



LGKZNG07-2022-MAY

REGION: ALL

Application Number: APP0140346

Applicant: TG ZONDI 3)

ID NO. 5509090832085
Association: PATA TAXI ASSOCIATION

Existing Licence Holder: IT ZONDI 5)

ID NO. 7411085328088

Type of application: DECEASED TRANSFER 7)

Vehicle Type: MINIBUS 9)

11) Region: UMGUNGUNDLOVU

2) Gazette Number: LGKZNG07-2022-MAY

4) **Applicant Address:** 1903 VUBAMASI KWAPATA LOCATION PIETERMARITZBURG 3201

Existing Licence Holder Address: 2481 UNIT H PATA 6)

PIETERMARITZBURG

Operating Licence Number: LGKZN0403000560 8)

1 X 15 (SEATED) + 0 (STANDING) 10)

12.1 22068T22068T00052496 - FLATS .

INBOUND: FROM PATA TAXI TERMINAL/S (KPE0153) TO PIETERMARTZ: BOURKE-SLATTER (KPC0018)
ROUTE: POLITIQUE, S1, S18, S108, RETURN S18, S1, POLITIQUE, MOUNT PATRIDGE, ROUTE 13, MR7, MOSES MABHIDA (EDENDALE), LANGALIBALELE (LONGMARKET), RETIEF, PIETERMARITZ, SLATTER STREET.

OUTBOUND: FROM PIETERMARITZ, BOURKE-SLATTER (KPC0018) TO PATA TAXI TERMINAL/S (KP®153) ROUTE: PIETERMARITZ, PINE, MOSES MABHIDA (EDENDALE) MR7, ROUTE 13, MOUNT PARTRIDGE, POLITIQUE.

ALTERNATIVE ROUTING OUTBOUND

A: PIETERMARITZ, WEST STREET BUS/TAXISTATION, WEST, LOOP.MOSES MABHIDA (EDENDALE), MR, ROUTE13, MOUNT PARTRIDGE, POLITIQUE B:PIETERMARITZ,WEST STREET BUS/TAXI STATION, WEST BURGER,MOSES MABHIDA(EDENDALE), MR, ROUTE 13, MOUNT PARTRIDGE,POLITIQUE C:PIETERMARITZ,WEST STREET BUS/TAXI STATION, WEST, PRINCE ALFRED,CAMPSDRIFT,MOSES MABHIDA (EDENDALE), MR, ROUTE 13, MOUNT PARTRIDGE, POLITIQUE.

RESTRICTION: ALONG ROUTE 13, ONLY OFF-LOADING OF PASSENGERS IS PERMITTED. THE LOADING OF PASSENGERS ALONG THIS SECTION OF THE ROUTE IS NOT PERMITTED.

SPECIAL CONDITIONS

NONE
DISPUTES AGAINST PATA TAXI ASSOCIATION

BY AZALEA TAXI ASSOCIATION.



LGKZNG07-2022-MAY

REGION: ALL

Application Number: APP0140347

3) Applicant: TG ZONDI ID NO. 5509090832085

Association: PATA TAXI ASSOCIATION

Existing Licence Holder: IT ZONDI 5)

ID NO. 7411085328088

Gazette Number: LGKZNG07-2022-MAY 2)

4) **Applicant Address:** 1903 VUBAMASI KWAPATA LOCATION PIETERMARITZBURG 3201

Existing Licence Holder Address: 6)

2481 LINIT H PATA PIETERMARITZBURG

Type of application: RENEWAL AND DECEASED TRANSFER 7)

Vehicle Type: MINIBUS 9)

Operating Licence Number: LGKZN0403001927 8)

1 X 15 (SEATED) + 0 (STANDING) 10)

11) Region: UMGUNGUNDLOVU

12.1 22068T22068T00052500 - MALUKAZI.

INBOUND: FROM PATA TAXI TERMINAL/9 (KPE0153) TO PIETERMARITZ:BOURKE-SLATTER (KPC018)
ROUTE: POLITIQUE, V680, V686, RETURN V686, V680 (TO BRIDGE), RETURN V680, POLITIQUE, H1, RETURN H1, POLITIQUE, MOUNTPATRIDGE, ROUTE
13, MR7,MOSES MABHIDA (EDENDALE),LANGALIBALELE(LONGMARKET),RETIEF,PIETERMARITZ,SLATTER STREET.

OUTBOUND: FROM PIETERMARITZ:BOURKE-SLATTER(KPC0018) TO PATATAXITERMINAL/9 (KPE0153)
ROUTE: PIETERMARITZ,PINE,MOSES MABHIDA(EDENDALE),MR7,ROUTE13, MOUNT PATRIDGE, POLITIQUE, V680 (TO BRIDGE)RETURN V680, V686, RETURN V686, V680, POLITIQUE, H1,POLITIQUE.

ALTERNATIVE ROUTINGS

OUTBOUND

OUIBOUND
A.PIETERMARITZ, WEST STREET BUS/TAXI STATION, WEST, LOOP, MOSES MABHIDA(EDENDALE), MR, ROUTE 13, MOUNT PATRIDGE, POLITIQUE, V680 (TO BRIDGE)RETURN V680, V686, RETURN V686, V680, POLITIQUE, H1, RETURN H1, POLITIQUE
B.PIETERMARITZ, WEST STREET BUS/TAXI STATION, WEST, BURGER, MOSES MABHIDA(EDENDALE), MR, ROUTE13, MOUNT PATRIDGE, POLITIQUE, V680 (TO BRIDGE)RETURN V680, V686, RETURN V686, V680, POLITIQUE, H1, RETURN H1, POLITIQUE
C.PIETERMARITZ, WESTSTREET/TAXISTATION, WEST, PRINCE ALFRED, CAMPSDRIFT, MOSES MABHIDA(EDENDALE), MR, ROUTE 13, MOUNT PARTRIDGE, POLITIQUE, V680 (TO BRIDGE), RETURNV680, V686, RETURN V686, V680, POLITIQUE, H1 RETURN H1, POLITIQUE.

RESTRICTIONS:
ALONG ROUTE 13, ONLY OFF-LOADING OF PASSENGERS IS PERMITTED. THE LOADING OF PASSENGERS ALONG THIS SECTION OF THE ROUTE IS NOT

PERMITTED. SPECIAL CONDITIONS:

NONE

12.2

DISPUTES AGAINST PATA TAXI ASSOCIATION BY DAMBUZA TAXI ASSOCIATION.

22068T22068T00052496 - FLATS

INBOUND: FROM PATA TAXI TERMINAL/8 (KPE0153) TO PIETERMARTZ: BOURKE-SLATTER (KPO018)
ROUTE: POLITIQUE, S1, S18, S108, RETURN S18, S1, POLITIQUE, MOUNT PATRIDGE, ROUTE 13, MR7, MOSES MABHIDA (EDENDALE), LANGALIBALELE (LONGMARKET), RETIEF, PIETERMARITZ, SLATTER STREET.

OUTBOUND: FROM PIETERMARITZ, BOURKE-SLATTER (KPC0018) TO PATA TAXI TERMINAL/S (KP®153) ROUTE: PIETERMARITZ, PINE, MOSES MABHIDA (EDENDALE) MR7, ROUTE 13, MOUNT PARTRIDGE, POLITIQUE.

ALTERNATIVE ROUTING

ALTERNATIVE ROUTING
OUTBOUND
A: PIETERMARITZ, WEST STREET BUS/TAXISTATION, WEST, LOOP.MOSES MABHIDA (EDENDALE), MR, ROUTE13, MOUNT PARTRIDGE, POLITIQUE
B:PIETERMARITZ,WEST STREET BUS/TAXI STATION, WEST, BURGER, MOSES MABHIDA (EDENDALE), MR, ROUTE 13, MOUNT PARTRIDGE, POLITIQUE
C:PIETERMARITZ,WEST STREET BUS/TAXI STATION, WEST, PRINCE ALFRED, CAMPSDRIFT, MOSES MABHIDA (EDENDALE), MR, ROUTE13, MOUNT
PARTRIDGE, POLITIQUE.

RESTRICTION: ALONG ROUTE 13, ONLY OFF-LOADING OF PASSENGERS IS PERMITTED. THE LOADING OF PASSENGERS ALONG THIS SECTION OF THE ROUTE IS NOT PERMITTED.

SPECIAL CONDITIONS

DISPUTES AGAINST PATA TAXI ASSOCIATION

BY AZALEA TAXI ASSOCIATION



LGKZNG07-2022-MAY **REGION: ALL**

12.3 22068T22068T00132132 - WATERCAN.

INBOUND: FROM PATA TAXI TERMINAUS/\$ (KPE0153) TO PITERMARITZ:BOURKE-SLATTER (KPC0018) ROUTE: POLITIQUE TO AZALEA UNIT S (WATERCAN)-POLITIQUE ROAD (KPE0162).

RETURN.

POLITIQUE, MOUNT PATRIDGE, ROUTE 13, MR7, MOSES MABHIDA (EDENDALE), LANGALIBALELE (LONGMARKET), RETIEF, PIETERMARITZ, SLATTER STREET.

OUTBOUND: FROM PIETERMARITZ, BOURKE-SLATTER (KPC0018) TO PATA TAXI TERMINAL/S (KPE0153). ROUTE: PIETERMARITZ, PINE, MOSES MABHIDA (EDENDALE),MR7, ROUTE 13, MOUNT PATRIDGE,POLITIQUE.

ALTERNATIVE ROUTING:

AL TERMATIVE ROUTING.
INBOUND
A:POLITIQUE, S1, Y957, POLITIQUE TO AZALEA UNIT S (WATERCAN)POLITIQUE ROAD (KPE 0162), RETURN POLITIQUE, MOUNT PATRIDGE,
ROUTE 13, MR7, MOSES MABHIDA(EDENDALE), LANGALIBALELE
(LONGMARKET)RETIEF, PIETERMARITZ, SLATTER

(LONGMARKET) RETIEF, PIETERMARTIZ, SLATTER
OUTBOUND
A:PIETERMARITZ, WEST STREET BUS/TAXI STATION, WEST, LOOP, MOSES
MABHIDA (EDENDALE)MRY ROUTE 13, MOUNT PATRIDGE, POLITIQUE
B:PIETERMARITZ, WEST STREET BUS/ TAXI STATION, WEST, BURGER, MOSES
MABHIDA (EDENDALE) ROUTE13, MOUNT PARTRIDGE, POLITIQUE
C:PIETERMARITZ, WEST STREET BUS/TAXI STATION, WEST, PRINCE ALFRED,

CAMPSDRIFT, MOSES MABHIDA (EDENDALE), MR7, ROUTE 13, MOUNT PATRIDGE, POLITIQUE RESTRICTIONS:

ALONG ROUTE 13, ONLY OFF-LOADING OF PASSENGERS IS PERMITTED. THE LOADING OF PASSENGERS ALONG THIS SECTION OF THE ROUTE IS NOT PERMITTED.

SPECIAL CONDITIONS:

NONE

DISPUTES AGAINST PATA TAXI ASSOCIATION NONE.

3)

12.2



GAZETTE

LGKZNG07-2022-MAY

REGION: ALL

Application Number: APP0140349

Applicant: S BINDA

ID NO. 9211280172085 Association: ISIPINGO MOBENI TAXI ASSOCIATION

Existing Licence Holder: NOT APPLICABLE **ID NO.** NOT APPLICABLE 5)

Type of application: NEW OPERATING LICENCE 7)

Vehicle Type: MINIBUS 9)

Region: NINGIZMU 1 11)

2) Gazette Number: LGKZNG07-2022-MAY

Applicant Address: 7 OPPENHEIMER ROAD UNIT 39 4) UMBONGINTWINI 4126

Existing Licence Holder Address: NOT APPLICABLE 6)

Operating Licence Number: LGKZN1103000409 8)

1 X 13 (SEATED) + 0 (STANDING) 10)

2206LS2206LS00053499 - ISIPINGO TO MOBENI 12.1

ISIPINGO TO MOBENI RAIN 32
FROM APPROVED MUNICIPALI RANK A IN ISIPINGO NORTH ONTO OLD MAIN ROAD ISIPINGO, RIGHT ONTO OLD SOUTH COAST ROAD, RIGHT ONTO SOUTH COAST ROAD DIRECT TO APPROVED MUNICIPAL RANK 32? IN MOBENI DROPPING AND PICKING PASSENGERS AND RETURN ALTERNATIVE ROUTE: 1.2. FROM APPROVED MUNICIPAL RANK 7A? IN ISIPINGO NORTH ONTO OLD MAIN ROAD ISIPINGO RIGHT ONTO POROSPECTON ROAD, LEFT ONTO SOUTH COAST ROAD, DIRECT TO APPROVED MUNICIPAL RANK 32? IN MOBENI DROPPING AND PICKING PASSENGERS AND RETURN.

2209WC2202JH00053500 - ISIPINGO TO CLAIRWOOD (HOSPITAL)
FROM APPROVED MUNICIPAL RANK A IN ISIPINGO NORTH ONTO OLD MAIN ROAD ISIPINGO, RIGHT ONTO PROSPECTON ROAD, LEFT ONTO SOUTH
COAST ROAD, LEFT ONTO PENDLE BURY ROAD, RIGHT ONTO LEICESTER, LEFT ONTO CROWE ROAD TO CLAIRWOOD HOSPITAL DROPPING AND PICKING PASSENGERS AND RETURN.



LGKZNG07-2022-MAY

REGION: ALL

Application Number: APP0140351

Applicant: BD MPUNGOSE ID NO. 9307225727080
Association: NOT AVAILABLE 3)

Existing Licence Holder: NOT APPLICABLE **ID NO.** NOT APPLICABLE 5)

Type of application: NEW OPERATING LICENCE

Vehicle Type: MOTORCAR

11) Region: ZULULAND

Gazette Number: LGKZNG07-2022-MAY 2)

Applicant Address: P O BOX 25 ULUNDI 4)

Existing Licence Holder Address: NOT APPLICABLE 6)

Operating Licence Number: NOTAVAILABLE 8)

1 X 3 (SEATED) + 0 (STANDING) 10)

12.1 KZPRERC2840934 - FROM ULUNDI CENTRAL BUILDING NEXT TO HUNGRY LION TO DIFFERENT DESTINATIONS WITHIN 50KM RADUIS AND RETURN.



LGKZNG07-2022-MAY

REGION: ALL

1)	Application Number: APP0140353
----	--------------------------------

Applicant: FV GCABA 3)

ID NO. 5409135641080 Association: ZAMOKUHLE TAXI ASSSOCIATION (PORT SHEPS)

Existing Licence Holder: NOT APPLICABLE **ID NO.** NOT APPLICABLE 5)

7)

9) Vehicle Type: MINIBUS

Type of application: NEW OPERATING LICENCE

Region: UGU-OGWINI 11) 2100HE21004R10054976 - PORT SHEPSTONE TO DURBAN

PORT SHEPSTONE ALONG RYDER STREET JOINING R102 TO HIBBERDENE LOAD HIBBERDENE, FAFA, UMKOMAAS, AMANZIMTOTI JOINING JOURNEY ROAD TO OFF LOAD ISIPHINGO, REUNION, WEMA TO BROOK STREET61, AND RETURN TO PORT SHEPSTONE OFFLOAD, UMTHWALUME, HIBBERDENE TO PORT SHEPSTONE TAXI RANK RYDER STREET.

12.2 22067A22066O10054977 - 2. PORT SHEPSTONE TO UMZINTO

PORT SHEPSTONE TAXI RANK ALONG RYDER STREET JOINING R102 TO HIBBERDEN JOINING SEZELA ROAD TO UMZINTO TAXI RANK RETURN TO PORT SHEPSTONE TAXI RANK OFF LOAD FAFA, HIBBERDENE DIRECT TO PORT SHEPSTONE TAXI RANK.

2) Gazette Number: LGKZNG07-2022-MAY

> Applicant Address: P O BOX 1163 PORT SHEPSTONE

4)

8)

Existing Licence Holder Address: NOT APPLICABLE 6)

Operating Licence Number: LGKZN1003000245

10)



LGKZNG07-2022-MAY

REGION: ALL

Application Number: APP0140355

Applicant: FV GCABA 3)

ID NO. 5409135641080 Association: ZAMUKUKHANYA TAXI OWNERS ASSOCIATION

Existing Licence Holder: NOT APPLICABLE **ID NO.** NOT APPLICABLE 5)

Type of application: NEW OPERATING LICENCE

Vehicle Type: MINIBUS

Region: UGU-OGWINI 11)

2) Gazette Number: LGKZNG07-2022-MAY

Applicant Address: 4) P O BOX 1163 PORT SHEPSTONE

Existing Licence Holder Address: NOT APPLICABLE 6)

Operating Licence Number: LKNKZN0117641 8)

1 X 15 (SEATED) + 0 (STANDING) 10)

12.1 22067A22067A00051981 - PORT SHEPSTONE TO MBOTSHE

FROM PORT SHEPSTONE APPROVED TAXI RANK INTO RYDER STREET TURN RIGHT INTO PORT SHEPSTONE OLD MAIN ROAD CR107 AND PROCEED TO MBOTSHE AREA. OFF LOAD AND RETURN ALONG FORWARD ROUTE IN REVERSE.

22067A22067A00051983 - PORT SHEPSTONE TO MGANKA

FROM PORT SHEPSTONE APPROVED TAXI RANK INTO RYDER STREET TURN RIGHT INTO PORT SHEPSTONE OLD MAIN ROAD CR107 PROCEED ALONG R107 AND PASS BHOBHOYI TURN LEFT INTO D1014 AND PROCEED TO MGANKA. OFF LOAD, LOAD AND RETURN ALONG FORWARD ROUTE IN REVERSE.



LGKZNG07-2022-MAY

REGION: ALL

Application Number: APP0140357

Applicant: FV GCABA 3)

ID NO. 5409135641080 Association: ZAMOKUHLE TAXI ASSSOCIATION (PORT SHEPS)

Existing Licence Holder: NOT APPLICABLE **ID NO.** NOT APPLICABLE 5)

Type of application: NEW OPERATING LICENCE

Vehicle Type: MINIBUS

Region: UGU-OGWINI 11)

2) Gazette Number: LGKZNG07-2022-MAY

Applicant Address: 4) P O BOX 1163 PORTS SHEPSTONE

Existing Licence Holder Address: NOT APPLICABLE 6)

Operating Licence Number: LKNKZN0118649 8)

1 X 15 (SEATED) + 0 (STANDING) 10)

2100HE21004R10054976 - PORT SHEPSTONE TO DURBAN 12.1

PORT SHEPSTONE ALONG RYDER STREET JOINING R102 TO HIBBERDENE LOAD HIBBERDENE, FAFA, UMKOMAAS, AMANZIMTOTI JOINING JOURNEY ROAD TO OFF LOAD ISIPHINGO, REUNION, WEMA TO BROOK STREET 61, AND RETURN TO PORT SHEPSTONE OFFLOAD, UMTHWALUME, HIBBERDENE TO PORT SHEPSTONE TAXI RANK RYDER STREET.

22067A22066O10054977 - 2. PORT SHEPSTONE TO UMZINTO 12.2

PORT SHEPSTONE TAXI RANK ALONG RYDER STREET JOINING R102 TO HIBBERDEN JOINING SEZELA ROAD TO UMZINTO TAXI RANK RETURN TO PORT SHEPSTONE TAXI RANK OFF LOAD FAFA, HIBBERDENE DIRECT TO PORT SHEPSTONE TAXI RANK.



LGKZNG07-2022-MAY

REGION: ALL

Application Number: APP0140358

3) Applicant: LS ZUNGU ID NO. 8410065910088

Association: NONGOMA TAXI ASSOCIATION

Existing Licence Holder: AM ZUNGU 5)

ID NO. 6201055584088

Existing Licence Holder Address: 6)

P.O. BOX 1851 NONGOMA

P O BOX 1851

NONGOMA

Applicant Address:

3950

2)

4)

Type of application: NORMAL TRANSFER

7)

Vehicle Type: MIDIBUS 9) Region: ZULULAND 11)

Operating Licence Number: LGKZN0803000889 8)

Gazette Number: LGKZNG07-2022-MAY

1 X 16 (SEATED) + 0 (STANDING) 10)

12.1 22076I2206YH10050369 - FROM NONGOMA TO ULUNDI AND RETURN

12.2 22076I2206WA10050370 - FROM NONGOMA TO MANDINI AND RETURN

12.3 22076I22074410050371 - FROM NONGOMA TO MTUBATUBA AND RETURN

12.4 2207612207SN10050372 - NONGOMA TO HLABISA

FROM NONGOMA TO HLABISA AND RETURN 12.5 22076I21004R10050355 - NONGOMA TO DURBAN

FROM AN APPROVED NONGOMA TAXI RANK, TURN RIGHT TO NONGOMA MAIN ROAD INTO 1866, PROCEED ALONG 1866 AND PASS ULUNDI AND MELMOTH (NO DROP OR PICK UP WILL BE MADE). PROCEED INTO 1834 AND PASS NDUNDULU AND TURN RIGHT INTO 1866 AND PASS ESHOWE. FROM ESHOWE TOWN TURN LEFT TO TOTAL GARAGE (WHICH IS REFRESHMENT AREA. NO DROP OR PICK UP WILL BE MADE). PROCEED ALONG 1866 AND PASS GINGINDLOVU (NO DROP OR PICK UP WILL BE MADE). AND PROCEED TO DOKODWENIN PON-RAMP TURN RIGHT AND JOIN 12 TOLL ROAD, PASS THROUGH UMVOTI PLAZA AND PASS BALLITO AND TURN INTO RIGHT INTO M (DROP MAY BE MADE, NO PICKUPS), AND PROCEED ALONG 184 TO DURBAN INTO ORDINANCE ROAD, TURN LEFT INTO SOLDIERS WAY (DROP OFF AT THE KINGS GATE), TURN RIGHT INTO LEOPOLD ROAD REACHING WARWICK AVENUE, TURN RIGHT AND (DROP CAN BE MADE AT MARKET, NO PICK-UPS.) PROCEED TO ALBERT ROAD AND TURN RIGHT TO UMNGENI ROAD, AND EXIT LEFT TO OSBORNE STREET AT THE APPROVED TAXI RANK. OFF LOAD, LOAD AND RETURN ALONG THE FORWARD ROUTE IN

ALTERANTIVE ROUTE

FROM APPROVED TAXI RANK IN NONGOMA FOLLOW ROUTE AS PER NO.1 ABOVE UP TO BALLITO, PROCEED ALONG NOT TOLL ROAD THROUGH UMVOTI PLAZA AND EXIT TO R102 AT THE GATEWAY MALL TO UMNGENI ROAD, TURN LEFT AND DROP OFF AT THE DURBAN STATION, PROCEED TO LEOPOLD ROAD AND DROP OFF AT KINGS GATE AND PROCEED ALONG AS DETAILED ABOVE.

FROM APPROVED TAXI RANK IN NONGOMA, PROCEED TO NO TOLL ROAD, EXITING LEFT INTO NO. PROCEED ALONG NO. EXIT TO M13. DROP-OFF AT ENGEN GARAGE, CROSS OVER TO WARWICK AVENUE, INTO ALICE ROAD (DROP WILL BE MADE AT GREY STREET), PROCEED TO AN APPROVED RANK AT OSBORNE STREET AND RETURN ALONG ROUTE NUMBER1 ABOVE.

12.6 22076I2202BQ10050359 - NONGOMA TO NEWCASTLE

> FROM NONGOMA TAXI RANK, TURN LEFT INTO R618, PROCEED ALONG R618 TO NGOME (DROP ONLY), AND TURN LEFT INTO R69, AND CROSS OVER TO R33 ALONG VRYHEID. PROCEED ALONG R34 AND BLOOD RIVIER T-JUNCTION TURN RIGHT INTO R34 PROCEED ALONG R34 TO UTRECHT (DROP CAN BE MADE ONLY). PROCEED ALONG R34 AND PASS OSIZWENI AND MADDENI (NO DROP ONLY) AND PROCEED TO NEWCASTLE, INTO NEWCASTLE TAXI RANK. OFF LOAD, LOAD AND RETURN ALONG THE FORWARD ROUTE IN REVERSE.

12.7 22076I2207J510050360 - NONGOMA TO VRYHEID

> FROM NONGOMA TAXI RANK, TURN LEFT INTO R618, PROCEED ALONG R618 TO NGOME (DROP CAN BE MADE ONLY), PROCEED ALONG R618 AND TURN LEFT INTO R69, PROCEED ALONG TO VRYHEID TAXI RANK. OFFLOAD, LOAD AND RETURN ALONG FORWARD ROUTE IN REVERSE

12.8 22076122076100050361 - NONGOMA TO PONGOLA

> FROM NONGOMA TAXI RANK, TURN RIGHT INTO P66, PROCEED ALONG R66 AND PASS MAHLANGASI (DROP CAN BE MADE), AND PROCEED TO MAGUDU ALONG R66, AT THE T JUNCTION TURN LEFT ALONG № ROAD, ENTERING TOWN, AND TURN RIGHT TO THE APPROVED TAXI RANK IN PONGOLA. OFF-LOAD, LOAD AND RETURN ALONG FORWARD ROUTE IN REVERSE.

22076|22077Z10050362 - NONGOMA TO MKHUZE

FROM NONGOMA TAXI RANK, TURN LEFT TO MAIN ROAD AND PROCEED TO THE JUNCTION AND TAKE RIGHT ALONG 18 18 AT SIPHAMBANWENI, TURN LEFT ALONG P234, AND PASS EKUTHOKOZENI (PICK-UPS IS MADE SUBJECT TO CONDITION5 BELOW), PROCEED ALONG P234 TO N2 AND CROSS OVER TO N2 TO MKHUZE MAIN ROAD AND TURN LEFT TO APPROVED TAXI RANK AT MKHUZE. OFFLOAD AND LOAD RETURN ALONG THE FORWARD ROUTE IN REVERSE

12.10 2207612207XJ10050363 - NONGOMA TO EMPANGENI

> FROM NONGOMA TAXI RANK TURN LEFT TO THE MAIN ROAD AT THE JUNCTION TURN RIGHT ALONG 1818, AND PASS ALONG BUXEDEN AND HLABISA (NO PICK AND DROP MADE), PROCEED TO MATUBATUBA, AT THE 12 JUNCTION, TURN RIGHT INTO N2 AND PROCEED TO RICHARDS BAY (DROP IS MADE, NO PICK UPS), PROCEED ALONG 834 TO EMPANGENI AND DROP OFF ONLY PASSENGERS ATB' RANK AND PROCEED TO 'A' RANK. OFF-LOAD, NO BETLINDAY ON THE PROPERTY OF THE PROPE LOAD AND RETURN ALONG THE FORWARD ROUTE IN REVERSE.

ALTERNATIVE ROUTE

ACTERIATIVE ACTOR
FROM NONGOMA TAXI RANK, TURN RIGHT ALONG R66 AND PASS ULUNDI (NO PICK OR DROP) AND PROCEED TO MELMOTH ALONG R66 AND DROP
WILL BE MADE ONLY. PROCEED ALONG R84 TO NDUNDULU (DROP ONLY), AND PROCEED ALONG R84 TO EMPANGENI. OFFLOAD AND LOAD AT
EMPANGENI 'A' RANK AND RETURN ALONG THE FORWARD ROUTE IN REVERSE.

12.11 22076122076100050365 - NONGOMA TO UMFOLOZI

FROM APPROVED TAXI RANK IN NONGOMA, TURN RIGHT INTO R66, PROCEED ALONG R66 AND PASS HOLINYOKA (DROPPING ONLY), TURN LEFT TO L428 TO EZIMPISINI AREA (DROPPING ONLY), AND RETURN TO R66, PROCEEDING ALONG R66 TO DENGE AREA (DROP ONLY), TURN RIGHT INTO D1819 TO KWA-MINYA AREA, INTO R618, TURN RIGHT TO NONGOMA TOWN 2 INTO R66 AND PROCEED TO KWA-GOMONDO AREA, TURN LEFT ALONG D1818 AND PROCEED TO KWAMPUNZA AREA AND RETURN TO R66. PROCEED ALONG R66 TO ESIGANGENI AREA AND TURN RIGHT INTO D1821 TO PHANGODE AND RETURN TO R66. PROCEED ALONG R66 TO MFEMFENI AREA, TURN LEFT INTO P703 TO MATHENI AREA AND UKHUKHO AND RETURN TO R66. PROCEED ALONG R66 TO MFEMFENI AREA, TURN LEFT INTO P703 TO MATHENI AREA AND UKHUKHO AND RETURN TO R66. PROCEED ALONG R66 TO MFEMFENI AREA, TURN LEFT INTO P703 TO MATHENI AREA AND THE FORWARD ROUTE IN REVERSE



LGKZNG07-2022-MAY **REGION: ALL**

12.12 22076122076100050366 - NONGOMA TO MAPHOPHOMA

FROM APPROVE TAXI RANK IN NONGOMA, TURN LEFT INTO MAIN ROAD, INTO ESIKHALENI AREAS TURN LEFT INTO 13810 TO MAPHOPHOMA. TURN LEFT INTO D1855 TO EKUVUKENI AREA AND RETURN BACK INTO D1810. PROCEED ALONG D1810 AND TURN RIGHT INTO D1853 TO SHELEZA AND PASS MPUMALANGA AREA AND RETURN BACK INTO D1810. PROCEED ALONG D1810 AND TURN LEFT INTO D1903 TO DABHAZI AREA AND RETURN BACK INTO D1810. PROCEED ALONG D1810 AND PASS HLAMBANYATHI AREA, INTO 1818 AND PASS HLABISA AND PROCEED TO MAPHOPHOMA APPROVED TAXI RANK. OFFLOAD, LOAD AND RETURN ALONG THE FORWARD ROUTE IN REVERSE.

12.13 22076I22076I00050367 - NONGOMA TO BUXEDEN

> FROM APPROVED TAXI RANK IN NONGOMA, INTO R618, AT ESIPHAMBANWENI TURN RIGHT INTO D1801 TO ESIKHOKHWANENI, TURN RIGHT INTO R618. AT ODUSHWINI AREA TURN RIGHT INTO D1856 TO ESIDINSINI AND PASS NJAMPELA AREA INTO D1810, TURN RIGHT INTO R66 INTO NONGOMA MAIN ROAD.

RANK. OFFLOAD, LOAD AND RETURN ALONG THE FORWARD ROUTE IN TOURS AND RETURN BACK TO R618 AND PROCEED TO ESINKONKONKO AREA, TURN LEFT INTO D2032 TO MTHWADLANA AREA AND RETURN BACK INTO R618 TO BUXEDEN TAXI RANK. OFFLOAD, LOAD AND RETURN ALONG THE FORWARD ROUTE IN REVERSE.

12.14 22076I22076I00050368 - NONGOMA TO USUTHU

> FROM APPROVED TAXI RANK IN NONGOMA TURN LEFT INTO R66. AT ESIGANGENI AREA TURN RIGHT TO DI821 TO PHANGODE. TURN RIGHT INTO D1820 TO USUTHU APPROVED TAXI RANK. OFFLOAD, LOAD AND RETURN ALONG THE FORWARD ROUTE IN REVERSE.



LGKZNG07-2022-MAY

REGION: ALL

Gazette Number: LGKZNG07-2022-MAY

Existing Licence Holder Address:

1 X 15 (SEATED) + 0 (STANDING)

Operating Licence Number: NOTAVAILABLE

Applicant Address:

KWAMBONAMBI

NOT APPLICABLE

1) App	lication	Number:	APP014	10360
---	-------	----------	---------	--------	-------

3) Applicant: N ZUMA ID NO. 4912235316082

Association: KWAMBONAMBI LOCAL & LONG D. TAXI ASS.

Existing Licence Holder: NOT APPLICABLE 5) **ID NO. NOT APPLICABLE**

Vehicle Type: MINIBUS

12.3

Type of application: NEW OPERATING LICENCE

Region: KING CETSHWAYO 11) 12.1 2207UV2206LS10055887 - KWAMBONAMBI TO DURBAN STATION.

> FROM KWAMBONAMBI TAXI RANK (LOT NO. 15977) IN REGIA STREET AT KWAMBONAMBI, GO DOWN THE ROAD (REGIA STREET), TURN RIGHT TO 1232, GO DOWN, TURN LEFT TO N2 FREÈWAY, TURN LÉFT TO M4, GO DOWN THE ROAD, TURN RIGHT TO M17, GO DOWN THEN TURN LEFT TO R102, DOWN TO DURBAN STATION, OFFLOAD AND RETURN WITHOUT PASSENGERS.

2)

4)

6)

8)

10)

2207UV22074410055893 - KWAMBONAMBI TO MTUBATUBA 12.2

FROM KWAMBONAMBI TAXI RANK IN REGIA STREET AT KWAMBONAMBI, GO DOWN THE ROAD (REGIA STREET), TURN RIGHT INTO 1232, GO DOWN THE ROAD, TURN LEFT INTO 1/2 FREEWAY, PASS PENICUICK, TEZA, SAFARI, KWAMSANI.

FROM KWAMBONAMBI TAXI RANK IN REGIA STREET AT KWAMBONAMBI, GO DOWN THE ROAD (REGIA STREET), TURN RIGHT INTO 1232, GO DOWN

THE ROAD, TURN LEFT ONTO N2 FREEWAY, PASS PENICUICK, TEZA, SAFARI, KWAMSANI, TURN RIGHT INTO 18618, RIGHT INTO THE PLATZA RANK, OFFLOAD AND RETURN WITHOUT PASSENGERS. 2207UV2207UV00055883 - GOINTETHE TO KWA MBONAMBI.

FROM GOINTHETHE STORE, TURN LEFT PASS MNDENI, PASS MHLAHLANCNI TO MANAZARETHEN, BACK TO VELA, PASS CASOLINE TO 1232

(MAPHELANE ROAD), GO ACROSS N2 FREEWAY, TO P232, TURN LEFT TO REGIA STREET, GO DOWN TO KWAMBONAMBI TAXI RANK. 2207UV2207UV00055889 - KWAMBONAMBI TO KWANGWANASE

12.4

FROM KWAMBONAMBI TAXI RANK IN REGIA STREET AT KWAMBONAMBI GO DOWN THE ROAD (REGIA STREET), TURN RIGHT TO **2**31, GO DOWN, TURN LEFT TO N2 FREEWAY, GO DOWN JOZINI19 ROAD TO R22, DOWN TO ITHALA COMPLEX TAXI RANK, OFFLOAD AND RETURN WITHOUT PASSENGERS.

125 2207UV2207UV00055891 - SOKHULU TO KWAMBONAMBI

FROM SOKHULU TAXI RANK, GO DOWN MAPHELANE ROAD, PASS CASOLINE SAW MILL, PASS MALANGA PAN, PASS QEDUSIZI BOTTLE STORE, GO ACROSS N2 FREEWAY, GO UP P232 ROAD, TURN LEFT TO REGIA STREET, GO DOWN THE ROAD TO KWAMBONAMBI TAXI RANK.

12.6 2207UV2207UV00055892 - KWAMBONAMBI TO DONDOTHA

FROM KWAMBONAMBI IN REGIA STREET AT KWAMBONAMBI, GO DOWN THE ROAD (REGIA STREET), TURN LEFT INTO 1232, GO UP THE ROAD, AT THE CROSS JUNCTION (OLD MTUBATUBA ROAD), GO STRAIGHT ACROSS TO 1497, PASS TANDAZA STORE, TURN RIGHT INTO 1299, PASS ESIGAGANENI, CONTINUE UNTIL YOU REACH DONDITHA TAXI RANK, OFFLOAD AND RETURN WITHOUT PASSENGERS.

2207UV2207W310055890 - KWAMBONAMBI TO RICHARDS BAY 12.7

> FROM KWAMBONAMBI TAXI RANK IN REGIA STREET AT KWAMBONAMBI, GO DOWN THE ROAD (REGIA STREET), TURN RIGHT TO \$\mathbb{R}22. GO DOWN TURN LEFT TO NZ FREEWAY, GO DOWN PASS MPOSA, PASS ENSELENI, TURN LEFT TO 1249, GO UP THE ROAD TURNING LEFT TO KRUGERRAND ROAD, GO DOWN TO CBD TAXI RANK AT RICHARDS BAY, OFFLOAD AND RETURN WITH PASSENGERS

12.8 2207UV2207XJ10055888 - KWAMBONAMBI TO EMPANGENI

> FROM KWAMBONAMBI TAXI RANK IN REGIA STREET AT KWAMBONAMBI GO DOWN THE ROAD (REGIA STREET), TURN LEFT TO 1232, GO UP THE ROAD TO P497, TURN RIGHT TO P511 TO BHUBHUBHU & MTHWANA THEN TURN BACK TO 1497, AGAIN PASS ZONZA, MBABE & MABHUYENI, GO DOWN AND TURN TO R34, GO DOWN UKULA STREET, TURN RIGHT TO BIYELA STREET, TURN RIGHT TO MAIN STREET, GO TO A-RANK EMPANGENI, OFFLOAD AND RETURN WITH PASSENGERS.

2207UV2209Q910055894 - KWAMBONAMBI TO NHLABANE RESERVE

FROM KWAMBONAMBI TAXI RANK IN REGIA STREET, GO DOWN THE ROAD (REGIA STREET), TURN RIGHT INTO 1232, GO DOWN, TURN LEFT ONTO N2 FREEWAY, TURN RIGHT INTO TANER ROAD, GO DOWN TO B-RANK, OFFLOAD AND RETURN WITHOUT PASSENGERS.

3)



GAZETTE

LGKZNG07-2022-MAY

REGION: ALL

Application Number: APP0140377

Applicant: MP MOTLOUNG ID NO. 5205215363086

Association: OSIZWENI TAXI ASSOCIATION

Existing Licence Holder: NOT APPLICABLE 5)

ID NO. NOT APPLICABLE

Type of application: NEW OPERATING LICENCE 7)

Vehicle Type: MINIBUS 91

Region: AMAJUBA 11)

Gazette Number: LGKZNG07-2022-MAY 2)

Applicant Address: 4) P O BOX 1068 NEWCASTLE KWAZULU-NATAL 2940

Existing Licence Holder Address: 6)

NOT APPLICABLE

Operating Licence Number: LGKZN0103000691 8)

1 X 14 (SEATED) + 0 (STANDING) 10)

12.1 2100F52100F500047716 - OSIZWENI TO NEWCASTLE

(A) OSIZWENI TAXI ASSOCIATION ROUTES TO NEWCASTLE STARTING POINTS

1. FROM SECTION C OSIZWENI (BOB'S SHOPPING COMPLEX).

(A) TURN LEFT TO KHUZANI SHOPPING COMPLEX ON THE INTERSECTIONTURN LEFT TO MSOMI, PROCEED AND TURN RIGHT TO MAKHANYA

ROAD PROCEED TILL INTERSECTION AND TURN RIGHT FIVE STAR SHOPPINGCENTRE, TURN LEFT TO XOLANI HIGH SCHOOL ROAD, PROCEED

TILLINTERSECTION AND TURN RIGHT TO EMPOMPINI CENTRE THEN TURNLEFT TO (R94) NEWCASTLE ROAD.

(B) TURN RIGHT TO LONG HOMES AREA, PROCEED AND TURN LEFT TO TOPRANK, PROCEED UNTIL VALLEY CAFE INTERSECTION AND TURN RIGHTTO

POLICE STATION ROAD AND ON THE INTERSECTION TURN LEFT TOWARD SIX, ZAMAZAMA, PROCEED TILL MAKHASANA INTERSECTION AND TURN

RIGHT, PROCEED AND TURN LEFT TO EMPOMPINI, TURN LEFT TO (R94) NEWCASTLE ROAD.

(C) PROCEED TO OSIZWENI HIGH SCHOOL TURN LEFT AND TURN RIGHT TOTOP RANK, PROCEED TILL VALLEY CAFE INTERSECTION, PROCEEDTILL

EGAGASINI GENERAL DEALER, PHUMLA MQASHI GENERAL DEALER, MAKHASANA GENERAL DEALER PROCEED AND TURN LEFT TO EMPOMPINIAREA

AND TURN LEFT TO (R34) NEWCASTLE ROAD.

TO NEWCASTLE

(A) PROCEED FROM MATHUKUSA INTERSECTION WITH (R34) NEWCASTLEROAD TILL N11 (NATIONAL ROAD)TURN TO LEFT TO N11 THEN TURNRIGHT TO LADYSMITH ROAD, ALLEN STREET AND TURN LEFT TOKIRKLAND STREET TURN RIGHT TO VOORTREKKER AND TO TONEWCASTLE TERMINUS AND

B) PROCEED FROM MATHUKUSA INTERSECTION WITH (R34) NEWCASTLEROAD TILL INTERSECTION TURN RIGHT TO N11 (NATIONAL ROAD) ANDPROCEED TILL THE LEFT OFF-RAMP TO ALBERT WESSEL DRIVE ANDPROCEED TO THE THIRD INTERSECTION AND TURN RIGHT TOLADYSMITH ROAD, ALLEN STREET AND TURN LEFT TO EITHERMURCHISON OR KIRKLAND STREET TURN RIGHT TO VOORTREKKER ROADTO NEWCASTLE TERMINUS AND RETURN ALONG THE RESERVE ROUTE TOOSIZWENI. CONDITIONS: NO PICKING UP OR DROPPING OFF ON THE N34 AND N11

12.2 2100F52100F500047717 - NEWCASTLE SUBURBS (EMAKHISINI) TO NEWCASTLE

NEWCASTLE SUBURBS (EMAKHISINI) ROUTES CONDITIONS:PASSENGERS ARE LOADED AND OFF-LOADED ANYWHERE AT THEIR REQUEST.STARTING NEWCASTLE SUBURBS (EMACHISINI) ROUTES CONDITIONS. ASSENDERS ARE LOADED AND OFF-LOADED ANTWHERE AT THEIR REQUEST. STARTING POINT NEWCASTLE TERMINUS FROM TERMINUS TURN LEFT TO VOORTREKKER ROAD AND TURN LEFT TO ALLEN STREET, PROCEED UNTIL DRAKENSBERG ROAD INTERSECTION AND TURN RIGHT TO DRAKENSBERG ROAD, PROCEED AND TURN LEFT TO TUGELA DRIVE AND TURN RIGHT TO VON ECK STREET, TURN LEFT TO AQUA-MARINE STREET AND TURN RIGHT TO AMETHYS STREET TURN RIGHT TO DRAKENSBERG ROAD, ON THE INTERSECTION TURN TO VICTORIA ROAD, PROCEED TILL HARDWICK STREET INTERSECTION AND TURN RIGHT TO MURCHISON ON THE SECOND INTERSECTION TURN RIGHT TO VOORTREKKER STREET, PROCEED TILL NEWCASTLE TERMINUS.

12.3 2100F52100F600047718 - OSIZWENI TO KWAMDAKANE

FROM TOP RANK TO MOVE BETWEEN OSIZWENI AND LEKKERWATER AREA TILL YOU CROSS THE BRIDGE OF NTENDEKA RIVER. CONTINUE AND MOVI BETWEEN MAFAHLAWANE AND (42) OR INVERNESS AREA. PROCEED TILL SKRAAM AREA NEAR RAMLAN STORE AND PROCEED TILL YOU CROSS MBABANE RIVER NEAR SPOOKMILL FARM AND PROCEED TILL SPRINGBOKLAAGTE, PROCEED TILL BLACKBANK PRIMARY SCHOOL, FAIRBREEZE PRIMARY SCHOOL AND KILKEEL PRIMARY SCHOOL, PROCEED TILL ANNIEVALE AREA TILL MDAKANE TERMINUS AND BACK TO OSIZWENI.

12.4 2100F52100F500047719 - OSIZWENI TO NEWCASTLE

> (A) SEVENTIEN, TEKU, NINE MILES TILL MATHUKUSA INTERSECTION AND TURN RIGHT TO NEWCASTLE INDUSTRIAL, PROCEED WITH ASIPHEPHE (A) SEVENTIEN, TEKU, NINE MILES TILL MATHUKUSA INTERSECTION AND TURN RIGHT TO NEWCASTLE INDUSTRIAL, PROCEED WITH ASIPHEPHE ROAD TILL ALBERT WESSEL DRIVE ON THE THIRD INTERSECTION TURN RIGHT TO DIESEL STREET AND TURN RIGHT TO GUTENBERG ROAD AND TURN LEFT TO STEPHENSON STREET, PROCEED TILL INTERSECTION AND TURN LEFT TO MARCONI DRIVE, PROCEED AND TURN RIGHT TO ALBERT WESSEL DRIVE INTERSECTION, THEN TURN RIGHT TO FARADAY STREET AND TURN RIGHT TO INDUSTRIA STREET, PROCEED TILL INTERSECTION NEAR CEMETERY AND TURN LEFT TO VAN DER BIJLROAD AND TURN RIGHT TO HARDWICK STREET TURN LEFT TO EITHER HARDING STREET OR MURCHISON STREET ON SECOND INTERSECTION TURN RIGHT TO ALLEN STREET AND TURN LEFT TO KIRKLAND STREET AND TURN RIGHT TO VOORTREKKER ROAD AND PROCEED TILL NEWCASTLE TERMINUS AND RETURN TO OSIZWENI.
>
> (B) (I)PROCEED FROM MATHUKUSA INTERSECTION WITH (R34) NEWCASTLETOAD TILL N11 (NATIONAL ROAD) TURN LEFT TO N1 THEN TURNRIGHT TO LADYSMITH ROAD, ALLEN STREET AND TURN LEFT TO KIRKLAND STREET TON INDERSTIED TO NEWCASTLE TERMINUS AND RETURN RIGHT TO VOORTREKKER ROAD AND TO NEWCASTLE TERMINUS AND RETURN RIGHT TO VOORTREKKER ROAD AND TO NEWCASTLE TERMINUS AND RETURN RIGHT TO VOORTREKKER ROAD AND TO NEWCASTLE TERMINUS AND RETURN RIGHT TO VOORTREKKER ROAD AND TO NEWCASTLE TERMINUS AND RETURN RIGHT TO VOORTREKKER ROAD AND TO NEWCASTLE TERMINUS AND RETURN RIGHT TO VOORTREKKER ROAD AND TO NEWCASTLE TERMINUS AND RETURN RIGHT TO VOORTREKKER ROAD AND TO NEWCASTLE TERMINUS AND RETURN RIGHT TO VOORTREKKER ROAD AND TO NEWCASTLE TERMINUS AND RETURN RIGHT TO VOORTREKER ROAD AND TO NEWCASTLE TERMINUS AND RETURN RIGHT TO VOORTREKER ROAD AND TO NEWCASTLE TERMINUS AND RETURN RIGHT TO VOORTREKER ROAD AND TO NEWCASTLE TERMINUS AND RETURN RIGHT TO VOORTREKER ROAD AND TO NEWCASTLE TERMINUS AND RETURN RIGHT TO VOORTREKER ROAD AND TO NEWCASTLE TERMINUS AND RETURN RIGHT TO VOORTREKER ROAD AND TO NEWCASTLE TERMINUS AND RETURN RIGHT TO VOORTREKER ROAD AND TO NEWCASTLE TERMINUS AND RETURN RIGHT TO VOORTREKER ROAD AND TO NEWCASTLE TERMINUS AND RETURN RIG

> RETURN.

(II)PROCEED FROM MATHUKUSA INTERSECTION WITH (R34) NEWCASTLE ROAD TILL INTERSECTION TURN RIGHT TO N11 (NATIONAL ROAD) AND PROCEED TILL THE LEFT OFF-RAMP TO ALBERT WESSEL DRIVE AND PROCEED TO THE THIRD INTERSECTION AND TURN RIGHT TO LADYSMITH ROAD ALLEN STREET AND TURN LEFT TO EITHER MURCHISON OR KIRKLAND STREET, TURN RIGHT TO VOORTREKKER ROAD TO NEWCASTLE TERMINUS AND RETURN.

2100F52100F500047724 - NEWCASTLE TO VRYHEID

ZIOUFSZIOUFSZIOUF // 24 - NEWCASTLE TO VRYHEID
FROM SIZEWETAXI RANK IN NEWCASTLE JOIN VOORTREKKER STREET LEFT INTO MURCHISON STREET RIGHT INTO ALLEN STREET CONTINUE ALONG
LADYSMITH ROAD, LEFT INTO R23 RIGHT INTO UTRECHT ROAD RIGHT INTO R34 LEFT AT BLOOD RIVER TO R34 INTO VRYHEID CONTINUE ALONG KERK
STREET TO THE STATION TAXI RANK IN VRYHEID AND RETURN OVER THE SAME ROUTE.TIME TABLE: AS AND WHEN REQUIRED TARIFF: AS PER
AGREEMENT RESTRICTION: BETWEEN NEWCASTLE AND VRYHEID NO PERSONS WILL BEPICKED UP AND ALSO BETWEEN VRYHEID AND NEWCASTLE



LGKZNG07-2022-MAY

REGION: ALL

2202BS2100F500050319 - OSIZWENI TO NEWCASTLE

FROM SECTION C OSIZWENI (BOB?S SHOPPING COMPLEX).

(A) TURN LEFT TO KHUZANI SHOPPING COMPLEX ON THE INTERSECTION TURN LEFT TO MSOMI, PROCEED AND TURN RIGHT TO MAKHANYA ROAD, PROCEED TILL INTERSECTION AND TURN RIGHT TO FIVE STAR SHOPPING CENTRE, TURN LEFT TO XOLANI HIGH SCHOOL ROAD, PROCEED TILL INTERSECTION AND TURN RIGHT TO EMPOMPINI CENTRE THEN TURN LEFT TO (PAY) NEWCASTLE ROAD.

(B) TURN RIGHT TO LONG HOMES AREA, PROCEED AND TURN LEFT TO TOP RANK, PROCEED UNTIL VALLEY CAFÉ INTERSECTION AND TURN RIGHT TO POLICE STATION ROAD AND ON THE INTERSECTION TURN LEFT TO WARD SIX, ZAMAZAMA, PROCEED TILL MAKHASANA INTERSECTION AND TURN RIGHT TO PROCEED AND TURN LEFT TO EMPOMPINI, TURN LEFT TO (R34) NEWCASTLE ROAD.

(C) PROCEED TO OSIZWENI HIGH SCHOOL TURN LEFT AND TURN RIGHT TO TOP RANK, PROCEED TILL VALLEY CAFÉ INTERSECTION, PROCEED TILL EGAGASINI GENERAL DEALER, PHUMLA MOASHI GENERAL DEALER, MAKHASANA GENERAL DEALER, PROCEED AND TURN LEFT TO EMPOMPINI AREA AND TIERN LEFT TO (R34) NEWCASTLE ROAD.

AND TURN LEFT TO (R34) NEWCASTLE ROAD.

A) PROCEED FROM MATHUKUSA INTERSECTION WITH (R34) NEWCASTLE ROAD TILL N11 (NATIONAL ROAD) TURN TO LEFT TO N11 THEN TURN RIGHT TO LADYSMITH ROAD, ALLEN STREET AND TURN LEFT TO KIRKLAND STREET TURN RIGHT TO VOORTREKKER ROAD AND TO NEWCASTLE TERMINUS AND RETURN.

B) PROCEED FROM MATHUKUSA INTERSECTION WITH (R34) NEWCASTLE ROAD TILL INTERSECTION TURN RIGHT TO N11 (NATIONAL ROAD) AND PROCEED TILL THE LEFT OFF-RAMP TO ALBERT WESSEL DRIVE AND PROCEED TO THE THIRD INTERSECTION AND TURN RIGHT TO LADYSMITH ROAD ALLEN STREET AND TURN LEFT TO EITHER MURCHISON OR KIRKLAND STREET, TURN RIGHT TO VOORTREKKER ROAD TO NEWCASTLE TERMINUS AND RETURN ALONG THE REVERSE ROUTE TO OSIZWENI. CONDITIONS: NO PICKING UP OR DROPPING OFF ON THE R34 AND N11

2202BQ2202BQ00050320 - NEWCASTLE TO BENONI 12.7

RIGHT TO BENONI STATION TAXI RANK. FROM BENONI STATION TAXI RANK TURN TO LUTON ROAD AND TURN RIGHT TO LIVERPOOL ROAD AND TURN LEFT TO LANCASTER ROAD, TURN RIGHT TO BENMINGHAM ROAD TURN RIGHT TO LINCOLN STREET TURN LEFT TO COMMISSIONER STREET AND TURN LEFT TO VAN DYK ROAD. TURN RIGHT TO BARRY MARAIS ROAD AND TURN RIGHT TO RE3 TO HEIDELBERG, RETURN VIA SAME ROADS AS FORWARD JOURNEY VIA HEIDELBERG, STANDERTON, VOLKSRUST

11)



GAZETTE

LGKZNG07-2022-MAY

REGION: ALL

Application Number: APP0140391

3) Applicant: SA MJAJA

ID NO. 6210305571084

Association: THUTHUKANI TAXI ASSOCIATION (HARDING)

Existing Licence Holder: NOT APPLICABLE 5)

ID NO. NOT APPLICABLE

Existing Licence Holder Address: 6)

NOT APPLICABLE

HARDING 4680

Applicant Address:

Type of application: NEW OPERATING LICENCE

Vehicle Type: MINIBUS Region: UGU-OGWINI

8) Operating Licence Number: LGKZN1003000228

Gazette Number: LGKZNG07-2022-MAY

10) 1 X 15 (SEATED) + 0 (STANDING)

12.1 22026D22026D00052013 - HARDING TAXI RANK TO WEZA SAWMILL.

> FROM APPROVED TAXI RANK IN HARDING TURN LEFT TO FIELD STREET UPON REACHING THE INTERSECTION, TURN LEFT INTO LIVINGSTONE STREET UNTIL YOU APPROACH THE LIVINGSTONE / HAWKINS STREET INTERSECTION; TURN RIGHT INTO HAWKINS STREET LEADING TO N.P. PROCEED ALONG N2 AND TURN LEFT (WEZA ROAD) INTO APPROVED TAXI RANK IN SAWMILL. OFFLOAD, LOAD AND RETURN ALONG THE FORWARD ROUTE IN REVERSE.

2)

4)

12.2 22026D21004R10052004 - HARDING TAXI RANK TO DURBAN.

> APPROVED TAXI RANK IN HARDING , TURN LEFT TO FIELD STREET UPON REACHING THE INTERSECTION, TURN LEFT INTO LIVINGSTONE STREET APPROVED TAX RANK IN HARDING, TURN LEFT TO FIELD STREET IDVON REACHING THE INTERSECTION, TURN LEFT INTO LIVINGSTONE STREET UNTIL APPROACHING IVINGSTONE / HAWKINS STREET LEADING TO NO. PROCEED ALONG NO. AND TURN TO THE RIGHT (EAST) PROCEED AND TURN LEFT INTO JOYNER ROAD, TURN LEFT INTO PROSPECTON ROAD, TURN RIGHT TO WILCOX ROAD, TURN RIGHT TO LID MAIN ROAD (TE HUIS), TURN RIGHT TO MOBENI ROAD JOIN HIMALAYAS ROAD (PENDLEBURY ROAD), TO RANK59A (OFFLOAD & LOAD), (SWINTON ROAD), PROCEED TO NO LUTHL YOU JOIN SMITH STREET, WARVICK AVENUE, OLD DUTCH ROAD, CENTENARY UNTIL YOU JOIN SMITH STREET, WARVICK AVENUE, OLD AND RETURN ALONG THE FORWARD ROUTE IN REVERSE

12.3 22026D22026D00052007 - HARDING TAXI RANK TO IZINGOLWENI.

FROM APPROVED TAXI RANK IN HARDING, TURN LEFT INTO FIELD STREET UPON REACHING THE INTERSECTION YOU TURN LEFT INTO LIVINGSTONE STREET UNTIL YOU APPROACH THE LIVINGSTONE / HAWKINS STREET INTERSECTION; TURN RIGHT INTO HAWKINS STREET LEADING TO NO. PROCEED ALONG NO-AUND TURN TO THE RIGHT (EAST) PROCEED UNTIL YOU TURN TO THE RIGHT INTO APPROVED TAXI RANK IN IZINGOLWENI. OFFLOAD, LOAD AND RETURN ALONG THE FORWARD ROUTE IN REVERSE.

22026D22068T10052008 - HARDING TAXI RANK TO PIETERMARITZBURG. 12.4

FROM HARDING TAXI RANK, TURN LEFT TO FIELD STREET, UPON REACHING THE INTERSECTION, TURN LEFT INTO LIVINGSTONE STREET UNTIL APPROACHING THE LIVINGSTONE / HAWKINS STREET INTERSECTION AND TURN RIGHT INTO HAWKINS STREET LEADING TO №. AT №, TURN TO THE LEFT (WEST) PROCEED UNTIL TURNING RIGHT TO R56. PROCEED ALONG R56 AND PASS UNZIMIKULU, IXOPO, RICHMOND, AND AT PIETERMARITZBURG EITHER TURN LEFT INTO COLLEGE ROAD OR TURN LEFT INTO COMMERCIAL ROAD UNTIL JOINING LONGMARKET STREET INTO APPROVED TAXI RANK IN PIETERMARITZBURG. OFFLOAD, LOAD AND RETURN ALONG THE FORWARD ROUTE IN REVERSE.

ONLY DROP OFF AT MZIMKHULU, IXOPO AND RICHMOND.

12.5 22026D22024E10052009 - HARDING TAXI RANK TO KOKSTAD

> FROM APPROVED TAXI RANK IN HARDING TURN LEFT INTO FIELD STREET UPON REACHING THE INTERSECTION, TURN LEFT INTO LIVINGSTONE STREET UNTIL YOU APPROACH THE LIVINGSTONE / HAWKINS STREET INTERSECTION TURN RIGHT INTO HAWKINS STREET LEADING TO NO. PROCEED ALONG N2 AND TURN LEFT (WEST) JOIN 766 AND PROCEED INTO APPROVED TAXI RANK IN KOKSTAD TAXI RANK OFFLOAD, LOAD AND RETURN ALONG THE FORWARD POLITY BY APPLICABLE. RETURN ALONG THE FORWARD ROUTE IN REVERSE.

12.6 22026D22026D00052010 - HARDING TAXI RANK TO EGUGWINI

> FROM APPROVED TAXI RANK IN HARDING TURN LEFT TO FIELD STREET UPON REACHING THE INTERSECTION, TURN LEFT INTO LIVINGSTONE STREET UNTIL APPROACHING THE LIVINGSTONE / HAWKINS STREET INTERSECTION; TURN RIGHT INTO HAWKINS STREET LEADING TO 1/2. PROCEED ALONG N2 AND TURN TO THE RIGHT, PROCEED UNTIL YOU TURN TO THE LEFT TO UMZIMKULU ROAD AND PROCEED INTO APPROVED TAXI RANK IN GUGWINI. OFFLOAD, LOAD AND RETURN ALONG THE FORWARD ROUTE IN REVERSE.

12.7 22026D22026D00052014 - HARDING TAXI RANK TO KWA MBOTHO.

> FROM APPROVED TAXI RANK IN HARDING TURN LEFT TO FIELD STREET UPON REACHING THE INTERSECTION TURN LEFT INTO LIVINGSTONE STREET UNTIL APPROACHING THE LIVINGSTONE / HAWKINS STREET INTERSECTION, TURN RIGHT INTO HAWKINS STREET LEADING TO M2. PROCEED ALONG N2. AND TURN RIGHT (EAST), PROCEED INTO APPROVED TAXI RANK IN KWAMBOTHO. OFFLOAD, LOAD AND RETURN ALONG THE FORWARD ROUTE IN REVERSE

12.8 22026D22026D00052016 - HARDING TAXI RANK TO NYUSWA.

> FROM APPROVED TAXI RANK IN HARDING TURN LEFT TO FIELD STREET UPON REACHING THE INTERSECTION. YOU TURN LEFT INTO LIVINGSTONE STREET UNTIL YOU APPROACH THE LIVINGSTONE / HAWKINS STREET INTERSECTION; TURN RIGHT INTO HAWKINS STREET LEADING TO N2. PROCEED ALONG N2 AND TURN RIGHT (EAST), PROCEED INTO APPROVED TAXI RANK IN NYUSWA. OFFLOAD, LOAD AND RETURN ALONG THE FORWARD ROUTE IN REVERSE

22026D22026D00052021 - HARDING TO UMZIMKHULU

FROM APPROVED TAXI RANK IN HARDING PROCEED ALONG HAWKINS STREET INTO N_c , JOIN R56 TO APPROVED TAXI RANK UMZIMKHULU. OFFLOAD, LOAD AND RETURN ALONG THE FORWARD ROUTE IN REVERSE.

12.10 22026D22026D00052022 - HARDING TO BIZANA

> FROM APPROVED TAXI RANK HARDING PROCEED ALONG HAWKINS STREET INTO N2, PROCEED UNTIL YOU JOIN GUNDRIFT/BIZANA, AND TURN LEFT INTO R56 TO APPROVED TAXI RANK IN BIZANA IN THE EASTERN CAPE. OFFLOAD, LOAD AND RETURN ALONG THE FORWARD ROUTE FORWARD ROUTE IN REVERSE.

22026D22026D00052025 - FROM APPROVED TAXI RANK IN HARDING PROCEED ALONG HAWKINS STREET INTO N2, PROCEED AND PASS KOKSTAD AND 12.11 TURN LEFT TOWARDS UNTATA AND TURN LEFT INTO R61 (PHAKADE) PROCEDD AND TURN RIGHT AT MAGUSHENI AND PROCEED TO FLAGSTAFF (DROP OFF), PROCEED ALONG R61 TO LUSIKISIKI TAXI RANK. OFFLOAD, LOAD AND RETURN ALONG THE FORWARD ROUTE IN REVERSE.
ALTERNATIVELY TURN AT MAGUSHENI (R61) TOWARDS BIZANA, TURN LEFT AND JOIN HARDING ROAD AT THE NOMLACU TURN OFF AND PROCEED TO HARDING



LGKZNG07-2022-MAY

REGION: ALL

| 12.12 | 22026D22067A10052006 - HARDING TO PORT SHEPSTONE

UPON LEAVING HARDING TAXI RANK, TURN LEFT TO FIELD STREET UPON REACHING THE INTERSECTION, TURN LEFT INTO LIVINGSTONE STREET UNTIL APPROACHING THE LIVINGSTONE / HAWKINS STREET INTERSECTION, AND TURN RIGHT INTO HAWKINS STREET LEADING TO 12. PROCEED ALONG N2, TURN TO THE RIGHT (EAST) AND PROCEED TO APPROVED TAXI RANK IN PORT SHEPSTONE. OFFLOAD, LOAD AND RETURN ALONG THE FORWARD ROUTE IN REVERSE.

12.13 22026D22026D00052012 - HARDING TO EKHWEZI

FROM APPROVED TAXI RANK IN HARDING TURN LEFT TO FIELD STREET UPON REACHING THE INTERSECTION, YOU TURN LEFT INTO LIVINGSTONE STREET UNTIL APPROACHING THE LIVINGSTONE / HAWKINS STREET INTERSECTION; TURN RIGHT INTO HAWKINS STREET LEADING TO N. PROCEED ALONG N.2 AND TURN LEFT (WEST) PROCEEDS INTO APPROVED TAXI RANK IN IKHWEZI (WEZA ROAD). OFFLOAD, LOAD AND RETURN ALONG THE FORWARD ROUTE IN REVERSE.

12.14 22026D22026D00052015 - HARDING TO SANTOMBE

FROM APPROVED TAXI RANK IN HARDING TURN LEFT TO FIELD STREET UPON REACHING THE INTERSECTION, TURN LEFT INTO LIVINGSTONE STREET UNTIL APPROACHING LIVINGSTONE / HAWKINS STREET INTERSECTION, TURN RIGHT INTO HAWKINS STREET LEADING TO 12. PROCEED ALONG N2 AND TURN RIGHT (EAST), PROCEED INTO APPROVED TAXI RANK IN SANTOMBE. OFFLOAD, LOAD AND RETURN ALONG THE FORWARD ROUTE IN REVERSE.

12.15 22026D22026D00052017 - HARDING TO RIETVLEI

FROM APPROVED TAXI RANK IN HARDING TURN LEFT TO FIELD STREET UPON REACHING THE INTERSECTION, TURN LEFT INTO LIVINGSTONE STREET UNTIL APPROACHING THE LIVINGSTONE:HAWKINS STREET INTERSECTION; TURN RIGHT INTO HAWKINS STREET LEADING TO 12. PROCEED ALONG N2 AND TURN LEFT (WEZA) PROCEED UNTIL YOU JOIN 766 (MANUBER) AND TURN RIGHT AND PROCEED INTO APPROVED TAXI RANK IN RIETVLEI. OFFLOAD, LOAD AND RETURN ALONG THE FORWARD ROUTE IN REVERSE.

12.16 | 22026D22026D00052018 - HARDING TO NGUNJINI

FROM APPROVED TAXI RANK IN HARDING TURN LEFT TO FIELD STREET UPON REACHING THE INTERSECTION, YOU TURN LEFT INTO LIVINGSTONE STREET UNTIL YOU APPROACH THE LIVINGSTONE / HAWKINS STREET INTERSECTION; TURN RIGHT INTO HAWKINS STREET LEADING TO NOT PROCEED ALONG NOT AND TURN LEFT AND PROCEED UNTIL YOU TURN TO THE RIGHT AT SINGISI ROAD AND PROCEED INTO APPROVED TAXI RANK IN NGUNGINI. OFFLOAD, LOAD AND RETURN ALONG THE FORWARD ROUTE IN REVERSE.

12.17 22026D22026D00052019 - HARDING TO KWA-GQIGQA

FROM APPROVED TAXI RANK IN HARDING TURN LEFT TO FIELD STREET UPON REACHING THE INTERSECTION, LEFT INTO LIVINGSTONE STREET UNTIL APPROACHING THE LIVINGSTONE; HAWKINS STREET INTERSECTION, TURN RIGHT INTO HAWKINS STREET LEADING TO 12. AT HAWKINS STREET TURN LEFT AND PROCEED ALONG BIZANA ROAD UNTIL YOU TURN TO THE LEFT TO KWA-GQIGQA ROAD 1827 AND PROCEED INTO APPROVED TAXI RANK. OFFLOAD, LOAD AND RETURN ALONG THE FORWARD ROUTE IN REVERSE.

12.18 22026D22026D00052020 - HARDING TO KWAMACHI

FROM APPROVED TAXI RANK IN HARDING TURN TO FIELD STREET UPON REACHING THE LIVINGSTONE / FIELD STREET INTERSECTION, YOU TURN LEFT INTO LIVINGSTONE STREET UNTIL YOU APPROACH THE LIVINGSTONE / HAWKINS STREET YOU TURN TO THE LEFT AND PROCEED WITH BIZANA ROAD UNTIL YOU TURN TO THE LEFT TO KWAMACHI ROAD F38 AND PROCEED INTO APPROVED TAXI RANK. OFFLOAD, LOAD AND RETURN ALONG THE FORWARD ROUTE IN REVERSE.

12.19 22026D22026D00052024 - FROM APPROVED TAXI RANK IN HARDING PROCEED ALONG HAWKINS STREET INTO N2, PROCEED TOWARDS KOKSTAD THEN TURN LEFT INTO N2 TOWARDS UMTATA, TURN LEFT INTO N61 (PHAKADE) PROCEED INTO APPROVED TAXI RANK IN FLAGSTAFF. OFFLOAD, LOAD AND RETURN ALONG THE FORWARD ROUTE IN REVERSE.

ALTERNATIVELY: TURN AT MAGUSHENI (1861) TOWARDS BIZANA, TURN LEFT AND JOIN HARDING ROAD AT THE NOMLACU TURN OFF PROCEED TO HARDING.

12.20 22026D11008Z10052026 - HARDING TO JOHANNESBURG

21. FROM APPROVED TAXI RANK HARDING PROCEED ALONG HAWKINS STREET INTO NO. JOIN R56, PASS UMZIMKHULU, RICHMOND, THORNVILLE, AND JOIN ALEXANDRA ROAD INTO COMMERCIAL STREET IN PIETERMARITZBURG, JOIN NO AND PASS HOWICK, MOOI RIVER, HARRISMITH, WARDEN, VILLIERS, HEIDELBERG, BOKSBURG, SPRUIT, ALBERTON AND JOINING NO TO RISSIK STREET AND TURN RIGHT INTO DE VILLIERS IN JOHANNESBURG PARK CITY TAXI RANK AND PROCEED INTO APPROVED TAXI RANK IN JOHANNESBURG. OFFLOAD, LOAD AND RETURN ALONG THE FORWARD ROUTE IN REVERSE.

12.21 22026D22026D00052011 - HARDING TO KWA-JALI

FROM APPROVED TAXI RANK IN HARDING TURN LEFT TO FIELD STREET UPON REACHING THE INTERSECTION, TURN LEFT INTO LIVINGSTONE STREET UNTIL APPROACHING THE LIVINGSTONE / HAWKINS STREET INTERSECTION; AND TURN RIGHT INTO HAWKINS STREET LEADING TO NO. PROCEED ALONG NO AND TURN LEFT (WEST), PROCEED UNTIL TURNING TO THE LEFT (WEZA ROAD), PROCEED AGAIN INTO APPROVED TAXI RANK IN KWA-JALI (D862). OFFLOAD, LOAD AND RETURN ALONG THE FORWARD ROUTE IN REVERSE.

12.22 22026D7204W610052027 - HARDING TO WELKOM

FROM APPROVED TAXI RANK IN HARDING PROCEED ALONG HAWKINS STREET INTO N2, JOIN R56, PASS UMZIMKHULU, RICHMOND, THORNVILLE, AND JOIN ALEXANDRA ROAD INTO COMMERCIAL STREET IN PIETERMARITZBURG, JOIN N3 AND PASS HOWICK, MOOI RIVER, HARRISMITH, JOIN N3 AND PASS BETHLEHEM, SENEKAL, WINBURG, JOIN R73 TO VIRGINIA INTO WELKOM TAXI RANK. OFFLOAD, LOAD AND RETURN ALONG THE FORWARD ROUTE IN REVERSE.

7)

9)

GAZETTE

LGKZNG07-2022-MAY

REGION: ALL

1) Application Number: APP0140393

3) Applicant: XB NXASANA ID NO. 7510015518088

Association: HIGHFLATS TAXI ASSOCIATION

5) Existing Licence Holder: BV GCWENSA ID NO. 5511045673085

Gazette Number: LGKZNG07-2022-MAY

4) Applicant Address: HLOKOZI LOCATION WARD 06 HIGHFLATS

3306

2)

6) Existing Licence Holder Address:

P O BOX 471 HIGHFLATS KWAZULU NATAL

3306

Type of application: NORMAL TRANSFER 8) Operating Licence Number: LGKZN0503000997

Vehicle Type: MINIBUS 10) 1 X 15 (SEATED) + 0 (STANDING)

11) Region: HARRY GWALA

2100HE2100H310048949 - HIGHFLATS TO PIETERMARITZBURG
FROM HIGH FLATS TAXI RANK, RIGHT INTO AND ALONG F612, TURN RIGHT INTO R56 AND PROCEED TO PORT SHEPSTONE ROAD TAXI RANK IN
RICHMOND AND RETURN TO R56 AND PROCEED TO PIETERMARITZBURG, ENTERING PIETERMARITZBURG ALONG RICHMOND ROAD, ALEXANDRA
ROAD, LEFT INTO COMMERCIAL ROAD, RIGHT INTO LONGMARKET STREET, LEFT INTO OLD MARKET TAXI RANK AND RETURN ALONG LONGMARKET
STREET, RIGHT INTO BOSCHOFF STREET, RIGHT INTO LOOP STREET, LEFT INTO COMMERCIAL ROAD AND RETURN TO HIGHFLATS ALONG THE SAME
ROUTE IN THE OPPOSITE DIRECTION.

12.2 2100HE22069U10048950 - HIGHFLATS TO IXOPO FROM HIGHFLATS TAXI RANK INTO ALONG R612 TO IXOPO, LEFT INTO MAIN STREET TO THE IXOPO TAXI RANK IN MAIN STREET AND RETURN TO HIGHFLATS TAXI RANK ALONG THE SAME ROUTE.

12.3 2100HE22066O10048951 - HIGHFLATS TO UMZINTO

FROM HIGHFLATS TAXI RANK, TURNS LEFT INTO R612 AND PROCEED TO UMZINTO TAXI RANK AND RETURN ALONG THE SAME ROUTE.

12.4 2100HE2100HE00048954 - PASSENGERS MAY BE PICKED UP AND / OR SET DOWN ONLY AT DESIGNATED TAXI RANKS OR TAXI STOPS, WHICH EXCLUDI BUS STOPS.

ON INBOUND TRIP TO DURBAN, NO PASSENGERS MAYBE PICKED UP EN ROUTE FROM ENTERING №, UNTIL REACHING 100A IN SYDNEY ROAD/ETNA LANE.

ON THE RETURN TRIP TO HIGHFLATS, NO PASSENGERS MAY BE SET DOWN UNTIL REACHING R612.

ENTRY OR RANKING ON PRIVATE PROPERTY IS NOT PERMITTED WITHOUT THE WRITTEN PERMISSION OF THE LANDLORD, A COPY OF WHICH MUST BE SUPPLIED TO THE BOARD.

WITHOUT HAVING ENTERED INTO AN AGREEMENT WITH OTHER OPERATORS ON A COMMON ROUTE AS CONTEMPLATED BY SECTION 8(2)(B) OF ACT 22 OF 2000, THE PICKING UP OR SETTING DOWN OF PASSENGERS ON SUCH ROUTE IS NOT PERMITTED. A COPY OF SUCH AGREEMENT MUST BE SUPPLIED TO THE BOARD.

RANK PERMITS ISSUED BY THE RESPECTIVE MUNICIPALITIES MUST BE OBTAINED AND PRODUCED IN RESPECT OF ALL LONG DISTANCE DESTINATIONS SUCH AS DURBAN AND PIETERMARITZBURG.

AT RANKS, WHETHER ON STREET OR OFF STREET, ONLY TAXI THAT CAN BE ACCOMODATED IN THE DERMACATED AREA MAY OCCUPY THE RANK. EXCESS VEHICLES MUST HOLD ELSEWHERE.



LGKZNG07-2022-MAY

REGION: ALL

1) Application Number: APP0140394

3) Applicant: PP ZONDI ID NO. 8408200705082

Association: ZWARTKOP TAXI ASSOCIATION

5) Existing Licence Holder: NOT APPLICABLE

ID NO. NOT APPLICABLE

7) Type of application: NEW OPERATING LICENCE

9) Vehicle Type: MINIBUS

11) Region: UMGUNGUNDLOVU

Gazette Number: LGKZNG07-2022-MAY

4) Applicant Address: 16 SHETLAND DRIVE GLENWOOD PIETERMARITZBURG 3201

6) Existing Licence Holder Address:

NOT APPLICABLE

8) Operating Licence Number: NOTAVAILABLE

10) 1 X 15 (SEATED) + 0 (STANDING)

12.1 2202GM22068T00051200 - 7.1. FROM GUBESHE TERMINUS TO SOMME STREET RANK (BELL TO HARVARD) KPH0003.

INBOUND: FROM GUBESHE TERMINUS, INTO MR139, INTO HILTON, INTO N3, INTO CAREL ORHTMANN ROAD, INTO DISTRICT ROAD, INTO WILSON ROAD, INTO ZEEDERBURGH ROAD WHICH BECOMES MAIN ROAD, INTO MORLING STREET AND PROCEED TO SOMME STREET RANK.

2)

7.2. FROM SOMME STREET RANK TO GUBESHE

OUTBOUND: FROM SOMME STREET RANK, INTO MAIN ROAD WHICH BECOMES ZEEDERBURGH, INTO WILSON ROAD, DISTRICT ROAD, INTO CAREL OHRTMANN ROAD, INTO P367 INTO M139 AND PROCEED TO GUBESHE TERMINUS.

12.2 2202GM238N1W00051170 - ZWARTKOP TAXI ASSOCIATION.

1.1 FROM GUBESHE TO RETIEF STREET TERMINAL

INBOUND: FROM GUBESHE TERMINUS INTO AND ALONG P399 INTO ZM109, INTO MR139, INTO SWEETWATERS ROAD, INTO SWARTKOP ROAD, INTO MAYORS WALK (M80), INTO AND ALONG BERG STREET TO THE RANK AT THE CORNER OF RETIEF AND BERG STREET.

1.2 FROM RETIEF STREET TERMINAL TO GUBESHE

OUTBOUND: FROM RETIEF STREET TERMINAL INTO BERG STREET, LEFT INTO EAST STREET, LEFT INTO BOOM STREET, RIGHT INTO RETIEF STREET, LEFT INTO VICTORIA ROAD WHICH BECOMES WINSTON ROAD AND RIGHT INTO MAYORS WALK WHICH BECOMES SWARTKOP ROAD AND INTO SWEETWATERS ROAD (M80), INTO M139, INTO ZM109, INTO P399 AND PROCEED TO GUBESHE TERMINUS.

12.3 22068822068T00051192 - ZAYEKA TO PIETERMARITZBURG

FROM ZAYEKA-BHEKIZIZWE SCHOOL (D1132), INTO AND ALONG P399 INTO ZM109, INTO MR139, INTO SWEETWATERS ROAD, INTO SWARTKOP ROAD, INTO MAYORS WALK (M80), INTO AND ALONG BERG STREET TO THE RANK AT THE CORNER OF RETIEF AND BERG STREET

FROM RETIEF STREET TERMINAL INTO BERG STREET, LEFT INTO EAST STREET, LEFT INTO BOOM STREET, RIGHT INTO RETIEF STREET, LEFT INTO VICTORIA ROAD WHICH BECOMES WINSTON ROAD AND RIGHT INTO MAYORS WALK WHICH BECOMES SWARTKOP ROAD AND INTO SWEETWATERS ROAD (M80), INTO M139, INTO ZM109, INTO P399 AND PROCEED TO ZAYEKA- BHEKIZIZWE SCHOOL (D1132).

12.4 22068T22068T00051191 - HILTON COLLEGE TO PIETERMARITZBURG

FROM HILTON COLLEGE INTO MR139, INTO HILTON (QUARRY SHOPPING CENTRE), RETURN TO NB INTERSECTION AND RIGHT INTO N3, INTO DUNCAN MCKENZIE, AND INTO HYSLOP ROAD, INTO COMMERCIAL ROAD AND LEFT INTO LONGMARKET STREET AND LEFT INTO FREEDOM SQUARE(NEW TAXI RANK).

FROM CITY TERMINAL (FREEDOM SQUARE), RIGHT INTO CHURCH STREET, LEFT INTO BOSHOFF STREET, INTO CHATTERTON ROAD, INTO THE IS, INTO HILTON (QUARRY SHOPPING CENTRE), RETURN TO HILTON AND PROCEED TO HILTON COLLEGE; AS PER THE FORWARD ROUTE IN REVERSE;

FROM CITY TERMINAL (FREEDOM SQUARE), RIGHT INTO CHURCH STREET, AND LEFT INTO NS, INTO HILTON (QUARRY SHOPPING CENTRE), RETURN TO HILTON AND PROCEED TO HILTON COLLEGE AS PER THE FORWARD ROUTE IN REVERSE.

12.5 22068T22068T00051193 - 4.1 FROM BHOBHONOMA (D1130) TO PIETERMARITZBURGH, RETIEF STREET TERMINAL.

INBOUND: FROM BHOBHONOMA, INTO AND ALONG P399 INTO ZM109, INTO MR139, INTO SWEETWATERS ROAD, INTO SWARTKOP ROAD, INTO MAYORS WALK (M80), INTO AND ALONG BERG STREET TO THE RANK AT THE CORNER OF RETIEF AND BERG STREET.

4.2 FROM RETIEF STREET TERMINAL TO BHOBHONOMA (D1130).

OUTBOUND: FROM RETIEF STREET TERMINAL INTO BERG STREET, LEFT INTO EAST STREET, LEFT INTO BOOM STREET, RIGHT INTO RETIEF STREET, LEFT INTO VICTORIA ROAD WHICH BECOMES WINSTON ROAD AND RIGHT INTO MAYORS WALK WHICH BECOMES SWARTKOP ROAD AND INTO SWEETWATERS ROAD (M80), INTO M139, INTO ZM109, INTO P399 AND PROCEED TO BHOBHONOMA.

12.6 22068T22068T00051197 - 6.1. FROM MBUTSHANA (A3683) TO HILTON HOTEL.

INBOUND: FROM MBUTSHANA, INTO P139 AND PROCED TO HILTON HOTEL DIRECT.

6.2. FROM HILTON HOTEL TO MBUTSHANA (A3683)

OUTBOUND: FROM HILTON HOTEL, INTO P 139 AND PROCEED TO MBUTSHANA DIRECT.

12.7 22068T238N1W00051194 - 5.1 FROM EZIBONIVINI TO RETIEF STREET TERMINAL.

INBOUND: FROM EZIBONIVINI, INTO AND ALONG P399 INTO ZM109, INTO MR139, INTO SWEETWATERS ROAD, INTO SWARTKOP ROAD, INTO MAYORS WALK (M80), INTO AND ALONG BERG STREET TO THE RANK AT THE CORNER OF RETIEF AND BERG STREET.

5.2 FROM RETIEF STREET TERMINAL TO EZIBONIVINI (P142).

OUTBOUND: FROM RETIEF STREET TERMINAL INTO BERG STREET, LEFT INTO EAST STREET, LEFT INTO BOOM STREET, RIGHT INTO RETIEF STREET, LEFT INTO VICTORIA ROAD WHICH BECOMES WINSTON ROAD AND RIGHT INTO MAYORS WALK WHICH BECOMES SWARTKOP ROAD AND INTO SWEETWATERS ROAD (M80), INTO M139, INTO ZM109, INTO P399 AND PROCEED TO EZIBONIVINI.



LGKZNG07-2022-MAY

REGION: ALL

| 12.8 | 22068T238N1W00051202 - MBUTSHANA TO RETIEF STREET (PIETERMARITZBURG)

FROM MBUTSHANA, INTO AND ALONG P399 INTO ZM109, INTO MR139, INTO SWEETWATERS ROAD, INTO SWARTKOP ROAD, INTO MAYORS WALK (M80), INTO AND ALONG BERG STREET TO THE RANK AT THE CORNER OF RETIEF AND BERG STREET.

OUTBOUND

FROM RETIEF STREET TERMINAL INTO BERG STREET, LEFT INTO EAST STREET, LEFT INTO BOOM STREET, RIGHT INTO RETIEF STREET, LEFT INTO VICTORIA ROAD WHICH BECOMES WINSTON ROAD AND RIGHT INTO MAYORS WALK WHICH BECOMES SWARTKOP ROAD AND INTO SWEETWATERS ROAD (M80), INTO M139, INTO ZM109, INTO P399 AND PROCEED TO MBUTSHANA.



LGKZNG07-2022-MAY

REGION: ALL

1)	Application Number: APP0140397	2)	Gazette Number: LGKZNG07-2022-MAY
3)	Applicant: MP MLAMBO ID NO. 8506105948085 Association: VRYHEID TAXI ASSOCIATION	4)	Applicant Address: P.O. BOX 1086 VRYHEID KWAZULU - NATAL
5)	Existing Licence Holder: NOT APPLICABLE ID NO. NOT APPLICABLE	6)	3100 Existing Licence Holder Address: NOT APPLICABLE
7) 9) 11)	Type of application: NEW OPERATING LICENCE Vehicle Type: MINIBUS Region: ZULULAND	8) 10)	Operating Licence Number: LGKZN0803000559 1 X 15 (SEATED) + 0 (STANDING)
12.1	2209R32209R300047992 - CHARTER SERVICE		
	FROM VRYHEID TAXI RANK TO POINTS WITHIN THE PROVINCE OF KWAZUL	U-NATAL	. AND RETURN.
12.2	2100M11000FT10047692 - VRYHEID TO WANDERERS & WOLMARANS (WAND	ERERS 8	& WOLMARANS)
	FROM RAILWAY STATION, TURN RIGHT INTO STRETCH CRESCENT, TO CHL STREET, LEFT INTO JOUBERT STREET, THEN RIGHT AGAIN INTO PIENAAR PASSING GREYLINGSTAD THEN RIGHT TO PG1 PASSING BALFOUR TO JOIN STREET, INTO DE VILLIERS, INTO WANDERERS STREET, TAXI RANK IN JOHA	STREET, N3 PASS	IN VOLKRUST, THEN CONTINUE WITH 23 PAST STANDERTON, SING HEIDELBERG TURN LEFT TO M2 WEST, TURN INTO RISSIK
12.3	2207J52100FK10047693 - VRYHEID PLAZA TAXI RANK TO NONGOMA		
	FROM VRYHEID PLAZA TAXI RANK INTO STRETCH CRESCENT ROAD, TURN PASS NGOME POLICE STATION THEN TURN RIGHT INTO 166, PROCEED ALC ROUTE		
12.4	2100M12206YW10047695 - VRYHEID PLAZA TAXI RANK TO MAHLABATHINI		
	FROM PLAZA TAXI RANK INTO CHURCH STREET, INTO R4 CONTINUE WITH TURN RIGHT INTO MAHLABATHINI THEN PROCEED TO MASHONA TAXI RAN		
12.5	2100M121005B10047696 - VRYHEID PLAZA TAXI RANK TO EMPANGENI		
	FROM VRYHEID PLAZA TAXI RANK IN VRYHEID INTO STRETCH CRESCENT, ROAD, PASS MELMOTH TURN LEFT TO NKWALINI, CONTINUE THE SAME RORETURN JOURNEY: SAME AS FORWARD JOURNEY.		
12.6	2100M12206LS10047697 - VRYHEID PLAZA TAXI RANK TO DURBAN		
	FROM VRYHEID PLAZA TAXI RANK LEFT INTO EAST STREET INTO 64 AND GINGINDLOVU TILL JOIN N2 PROCEED ALONG N2, PASS BALLITO THEN COI TURN RIGHT INTO LEOPARD STREET THEN JOIN BEREA ROAD, CONTINUE UMGENI ROAD AGAIN INTO NEW DURBAN STATION TAXI RANK AND RETUR RETURN JOURNEY: SAME AS FORWARD JOURNEY	NTINUE A	LONG THE COAST THEN TURN LEFT INTO UMGENI ROAD AND
12.7	2100M12100HB10047698 - VRYHEID PLAZA TO PONGOLA		
	FROM VRYHEID PLAZA TAXI RANK INTO STRETCH CRESCENT, TURN LEFT R69 THEN TURN LEFT INTO N2 AND PROCEED UNTIL REACHING PONGOLA		
	RETURN JOURNEY: SAME AS FORWARD.		
12.8	2100M12207J810047699 - VRYHEID PLAZA TO PAULPIETTERSBURG.		
	FROM VRYHEID PLAZA TAXI RANK INTO STRETCH CRESCENT ROAD, TURN AND TURN RIGHT INTO PAULPIETTERSBURG TAXI RANK.	LEFT IN	TO R69, TURN LEFT INTO P34/4, CONTINUE WITH THE SAME ROAD
	RETURN.		
	FROM VRYHEID PLAZA TAXI RANK, INTO CHURCH STREET, TURN RIGHT IN RIGHT INTO PAULPIETTERSBURG TAXI RANK AND RETURN. RETURN JOURNEY: SAME AS FORWARD JOURNEY.	TO EMMI	ET STREET, JOIN 183, CONTINUE WITH THE SAME ROAD AND TURN
12.9	2100M121004P10047700 - VRYHEID PLAZA TAXI RANK TO DUNDEE.		
	FROM VRYHEID PLAZA TAXI RANK, TURN RIGHT INTO CHURCH STREET, CO ALONG R33, TURN RIGHT INTO DUNDEE TAXI RANK AND RETURN.	ONTINUE	ALONG CHURCH STREET, JOIN R4 BECOMING R33, INTO AND
49.45	RETURN JOURNEY: SAME AS FORWARD JOURNEY.		
12.10	2100M12100F510047694 - VRYHEID PLAZA TAXI RANK TO NEWCASTLE. FROM VRYHEID TAXI RANK INTO CHURCH STREET, INTO R3 TURN RIGHT A RIGHT AND JOINING ALLEN STREET, PROCEED INTO NEWCASTLE TAXI RAI		
	RETURN JOURNEY: SAME AS FORWARD JOURNEY.		
12.11	KZPRERC2723138 - FROM VRYHEID PLAZA TAXI RANK TURN LEFT TO KERK 34/4 BECOMES MARSHALK STREET, BECOMES HOOG STREET, TURN RIGH LEFT TO N 2, BECOMES CHURCH STREET WHEN ENTERING PIET RETIEF, C RETIEF TAXI RANK AND RETURN ON THE SAME ROUTE. ALTERNATIVE ROUTE	T TO R33 PFF RAME	I, PASS PAUL PIETERSBURG, AND CONTINUE ALONG R33, TURN P AND TURN LEFT TO BRAND STREET AND TURN RIGHT TO PIET
	FROM VRYHEID TAXI RANK TURN RIGHT TO KERK STREET, RIGHT TO EMM HOOG STREET, RIGHT TO R33, PASS PAUL PIETERSBURG, LEFT TO N2, BE TURN LEFT TO BRAND STREET, AND TURN RIGHT TO PIET RETIEF TAXI RA	COMES (CHURCH STREET WHEN ENTERING PIET RETIEF, OFF RAMP AND

1)

7)



GAZETTE

REGION: ALL

LGKZNG07-2022-MAY

וין	Application Hambot. 74 1 0 1 10 1 11	
3)	Applicant: MJ NGUBANE ID NO. 6507095389084 Association: MASIBAMBISANE TAXI OWNERS ASSOCIATION	
5)	Existing Licence Holder: NOT APPLICABLE ID NO. NOT APPLICABLE	

Gazette Number: LGKZNG07-2022-MAY 2)

Applicant Address: 4) P.O. BOX 320 JOZINI KWAZULU-NATAL 3969

Existing Licence Holder Address: 6) NOT APPLICABLE

Type of application: NEW OPERATING LICENCE

Application Number: APP0140411

Operating Licence Number: LGKZN0603000405

Vehicle Type: MINIBUS 9)

1 X 15 (SEATED) + 0 (STANDING) 10)

Region: UMKHANYAKUDE 11)

12.1 KZPRERC2762240 - JOZINI TO MBAZWANA FROM JOZINI TAXI RANK TO MBAZWANA TURN RIGHT INTO P444, TURN RIGHT INTO P444 TO MBAZWANA AND RETURN, PICK AND DROP USING THE SAME ROUTE.

12.2 KZPRERC2762289 - JOZINI TO MSELENI

FROM JOZINI TAXI RANK TO MSELENI TURN RIGHT INTO P444 TO MSELENI D1885 PICK AND DROP AND RETURN, PICK AND DROP USING THE SAME

8)

12.3 KZPRERC2762338 - JOZINI TO KWAJOBE

> FROM JOZINI TAXI RANK TO KWAJOBE TURN RIGHT INTO P444 TURN RIGHT INTO D820 TO KWAJOBE PICK AND DROP AND RETURN BACK AND DROP OFF USING THE SAME ROUTE.

12.4 KZPRERC2762387 - JOZINI TO GUJINI

FROM JOZINI TAXI RANK TO GUJINI TURN RIGHT INTO A1138 GUJINI PICK AND DROP AND RETURN USING THE SAME ROUTE.

FROM JOZINI TAXI RANK TO MHLEKAZI MKUZE P-2-8 TURN LEFT INTO D1887 TO MHLEKAZI AND RETURN ON THE SAME ROUTE PICK AND DROP

12.6 KZPRERC2762485 - JOZINI TO VELAKUKHANYA

FROM JOZINI TAXI RANK TO VELAKUKHANYA MKUZE № TURN LEFT INTO D464 TURN LEFT INTO D464 TURN RIGHT INTO P2-8 TURN LEFT INTO A1160 TURN RIGHT INTO A1153 TO VELAKUKHANYA AND RETURN PICK AND DROP ON THE SAME ROUTE.

12.7 KZPRERC2762534 - JOZINI TO TSHANENI

FROM JOZINI TAXI RANK TO TSHANENI P2-8 TURN RIGHT INTO P236 TURN LEFT INTO D1823 TO MAVELA PICK AND DROP AND RETURN USING THE

12.8 KZPRERC2762583 - JOZINI TO MAVELA

> FROM JOZINI TAXI RANK TO MAVELA STORE P2-8 TURN RIGHT INTO P236 TURN LEFT INTO K1823 TO MAVELA PICK AND DROP AND RETURN PICK AND DROP ON THE SAME ROUTE

12.9 KZPRERC2762632 - JOZINI TO PONGOLA

> FROM JOZINI TAXI RANK TO PONGOLA TURN LEFT FROM TAXI RANK STRAIGHT AND TURN RIGHT INTO № TO PONGOLA TOWN PICK AND DROP AND RETURN USING THE SAME ROUTE

KZPRERC2762681 - JOZINI TO KWASIKHEMELELE 12.10

FROM JOZINI TAXI RANK TO KWASIKHEMELELE JOZINI N2 TURN RIGHT P522 TURN RIGHT INTO P449 LEFT D9 TURN D1834 AND GO STRAIGHT TO KWASIKHEMELELE PICK AND DROP AND RETURN USING THE SAME ROUTE.

12.11 KZPRERC2762730 - JOZINI TO EKUHLEHLENI

> FROM JOZINI TAXI RANK TO EKUHLEHLENI JOZINI N2 TURN RIGHT P522 BHAMBANANA TURN LEFT P443 TO D1841 TURN LEFT TO D1911 EKUHLEHLENI CLINIC PICK AND DROP AND RETURN USING THE SAME ROUTE

12.12 KZPRERC2762779 - JOZINI TO MANYISENI

FROM JOZINI TAXI RANK TO MANYISENI CLINIC JOZINI № TURN RIGHT AT BHAMBANANA TURN LEFT INTO P443 TO D1841 TO MANYISENI CLINIC PICK AND DROP AND RETURN USING THE SAME ROUTE.

12.13 KZPRERC2762828 - JOZINI TO INGWAVUMA

> FROM JOZINI TAXI RANK TO INGWAVUMA JOZINI № TURN RIGHT INTO P522 BHAMBANANA TURN LEFT INTO P443 TO INGWAVUMA PICK AND DROP AND RETURN USING THE SAME ROUTE.

JOZINI TO INGWAVUMA (ALTERNATIVE)

FROM JOZINI TAXI RANK TURN RIGHT INTO P522 TURN RIGHT INTO P522 TURN LEFT INTO D850 TURN LEFT INTO D1837 TO INGWAVUMA PICK AND DROP AND RETURN USING THE SAME ROUTE.

12.14 KZPRERC2762877 - JOZINI TO NDUMO

> FROM JOZINI TAXI RANK TURN RIGHT INTO P522 BHAMBANANA TURN RIGHT INTO P443 TURN LEFT INTO P435 UP TO NDUMO PICK AND DROP AND RETURN WITH PASSENGERS ON THE SAME ROUTE

12.15 KZPRERC2762926 - JOZINI TO HLUHLUWE

FROM JOZINI TAXI RANK TURN LEFT SRAIGHT WITH JOZINI ROAD AND ON № TURN LEFT STRAIGHT TO HLUHLUWE TAXI RANK AND RETURN WITH PASSENGERS USING THE SAME ROUTE.



LGKZNG07-2022-MAY REGION: ALL

12.16	KZPRERC2762975 - JOZINI TO MTUBATUBA
	FROM JOZINI TO MTUBATUBA TAXI RANK USING EAGLE TURN LEFT ON Nº TURN LEFT INTO R102 TO MTUBATUBA AND RETURN WITH PASSENGER USING THE SAME ROUTE.
12.17	KZPRERC2763024 - JOZINI TO EMPANGENI
	FROM JOZINI TAXI RANK TURN LEFT INTO P522 TURN LEFT INTO N2 STRAIGHT PASS HLUHLUWE, MTUBATUBA STRAIGHT THEN TURN RIGHT INTO R475 STRAIGHT AND TURN LEFT INTO MAIN ROAD THEN TURN RIGHT INTO TANNER ROAD UP TO B-RANK TAXI RANK AND RETURN WITH PASSENGERS USING THE SAME ROUTE.
12.18	KZPRERC2763073 - JOZINI TO MKHUZE
	FROM JOZINI TAXI RANK LEFT INTO № TAKE LEFT INTO KINGFISH LEFT INTO KLEBE UP TO MKHUZE TAXI RANK AND RETURN WITH PASSENGERS USING THE SAME ROUTE.
12.19	KZPRERC2763122 - JOZINI TO KWANGWANASE
	FROM JOZINI TAXI RANK TURN RIGHT INTO P522 IN T-JUCTION TURN RIGHT INTO P443 STRAIGHT TO KWANGWANASE TAXI RANK AND RETURN WITH PASSENGERS USING THE SAME ROUTE.
12.20	KZPRERC2763171 - JOZINI TO CALTONVILLE
	FROM JOZINI TAXI RANK TURN LEFT INTO P522, TURN RIGHT INTO N2 STRAIGHT PASS PONGOLA STRAIGHT PASS PIET RITIEF PASS ERMELO JOIN N7 TURN RIGHT INTO N3 STRAIGHT, TURN LEFT INTO R29 STRAIGHT PASS KLERSDORP THEN TURN RIGHT INTO R23 UP TO CARLTONVILLE AND RETURN WITH PASSENGERS USING THE SAME ROUTE.
12.21	KZPRERC2763220 - JOZINI TO JOHANNESBURG
	FROM JOZINI TAXI RANK TURN LEFT INTO P522 TURN RIGHT INTO N2 STRAIGHT INTO PONGOLA, PIET RETIEF TURN RIGHT TO R23, TURN LEFT TO MURRAY STREET R29 TO BETHAL, TRICHARD, KINROSE DEVON SPRINGS, TURN RIGHT R51, PAUL KRUGER HOOFWEG, TURN LEFT TO VOORTREKKER TO BENONI RANK, TURN LEFT TO R21 TO BOKSBURG TURN RIGHT TO R29, OR ERMELO, JOIN N17 STRAIGHT THEN TURN RIGHT INTO N3 STRAIGHT, TURN RIGHT INTO M2, TURN LEFT INTO RISSIK AND THEN TURN RIGHT DEVILLIERS TO PARK CITY AND RETURN OR TURN TO JOE SLOVO TURN LEFT TO WOLMARANE TURN LEFT HARRISSON TURN LEFT DEVILLIERS TO PARK CITY AND RETURN WITH PASSENGERS.
	JOZINI TO JOHANNESBURG (ALTERNATIVE)
	FROM JOZINI TAXI RANK TURN LEFT INTO P522 TURN RIGHT INTO N2 STRAIGHT INTO PONGOLA, PIET RETIEF TURN RIGHT TO R23, TURN LEFT R21 THEN TURN RIGHT R11, TURN LEFT TO MURRAY STREET R29 TO BETHAL, TRICHARD, KINROSE ALENDRA AND SPRINGS N17 TURN RIGHT VYFDELAAN R29, TURN RIGHT R51PAUL KRUGER HOOFWEG TURN LEFT TO BENONI R29 TURN LEFT TO VOORTREKKER STRAIGHT TO BENONI TAXI RANK TURN TO PIANTATION STREET M2, TURN LEFT TO RISSIK TURN RIGHT DEVILLIES TO PARK CITY IN JOHANNESBURG OR TURN LEFT JOE SLOVO, TURN LEFT TO WOLMARNE AND TURN LEFT HARRISSION TO DE VILLIES TO PARK CITY IN JOHANNESBURG AND RETURN WITH PASSENGERS USING THE SAME ROUTES.
12.22	KZPRERC2763269 - JOZINI TO ULUNDI
	FROM JOZINI TAXI RANK TURN LEFT INTO P522 TURN LEFT INTO N2 THEN TURN RIGHT INTO R618, TURN RIGHT INTO R66 STRAIGHT AND TURN RIGHT AGAIN IN PRINCESS MAGOGO UP TO ULUNDI TAXI RANK DROP OFF AND RETURN WITH PASSENGERS USING THE SAME ROUTE.
12.23	KZPRERC2763318 - JOZINI TO NONGOMA
	FROM JOZINI TAXI RANK TURN LEFT INTO P522, TURN LEFT ON N2 THEN TURN RIGHT INTO R618, TURN RIGHT INTO R66 UP TO NONGOMA TAXI RANK DROP OFF AND RETURN WITH PASSENGERS USING THE SAME ROUTE.
12.24	KZPRERC2763416 - JOZINI TO GOLELA
	FROM JOZINI TAXI RANK TURN LEFT INTO P522, TURN RIGHT INTO N2 AND TURN RIGHT INTO NO NAME ROAD GRAVELL ROAD UP TO GOLELA AND RETURN USING THE SAME ROUTE.
12.25	KZPRERC2763465 - JOZINI TO STANGER
	FROM JOZINI TAXI RANK TURN LEFT INTO P522, TURN RIGHT INTO N2 STRAIGHT THEN TURN LEFT INTO NO NAME ROAD AND TURN LEFT INTO STANGER UP TO STANGER TAXI RANK AND RETURN WITH PASSENGERS USING THE SAME ROUTE.
12.26	KZPRERC2763514 - JOZINI TO MABIBI
	FROM JOZINI TAXI RANK TURN RIGHT INTO P532, TURN RIGHT INTO P449 AND TURN LEFT INTO D9, TURN RIGHT INTO 1850 UP TO MABIBI AND RETURN USING THE SAME ROUTE.
12.27	KZPRERC2763563 - JOZINI TO EBUHLENI
	FROM JOZINI TAXI RANK TURN LEFT INTO P522 TURN LEFT INTO N2 THEN TURN LEFT INTO R618, TURN LEFT INTO D180, TURN RIGHT INTO D240, TURN RIGHT D1812 PICK AND DROP UP TO EBUHLENI AND RETURN USING THE SAME ROUTE.
12.28	KZPRERC2763808 - JOZINI TO MKHONJENI
	FROM JOZINI TAXI RANK TURN RIGHT INTO P522, TURN RIGHT INTO P449 THEN TURN LEFT INTO D9 STRAIGHT UP TO MKHONJANENI PICK AND DROP AND RETURN BACK WITH PASSENGERS.
12.29	KZPRERC2763759 - JOZINI TO MANABA
	FROM JOZINI TAXI RANK TURN RIGHT INTO P522 TURN RIGHT INTO P449 THEN TURN LEFT INTO D9, TURN RIGHT INTO D1850 TURN RIGHT INTO D1882 UP TO MANABA PICK AND DROP AND RETURN USING THE SAME ROUTE AND RETURN WITH PASSENGERS.
12.30	KZPRERC2763710 - JOZINI TO BIVA KLEBE
	FROM JOZINI TAXI RANK TURN RIGHT INTO P522, TURN RIGHT INTO P449 THEN TURN LEFT INTO D9, TURN RIGHT INTO D21 AND GO STRAIGHT UP TO BIZA PICK AND DROP AND RETURN USING THE SAME ROUTE.
12.31	KZPRERC2763661 - JOZINI TO MANGQUNGUBEZANA
	FROM JOZINI TAXI RANK TURN LEFT INTO P522, TURN LEFT INTO N2 THEN TURN LEFT INTO KING FISH, TURN RIGHT INTO P2/8 AND THEN TURN LEFT INTO D1887 UP TO MANGQUNGUBEZANA PICK AND DROP AND RETURN USING THE SAME ROUTE WITH PASSENGERS.
12.32	KZPRERC2763612 - JOZINI TO MASHAVANE
	FROM JOZINI TAXI RANK TURN RIGHT INTO P522 GO STRAIGHT UP TO T-JUNCTION THEN TURN LEFT INTO P443, TURN RIGHT INTO P1842 UP TO MASHAVANA PICK AND DROP AND RETURN WITH PASSENGERS USING THE SAME ROUTE.



GAZETTE LGKZNG07-2022-MAY REGION: ALL

12.33	KZPRERC2763857 - JOZINI TO GERMISTON
	FROM JOZINI TAXI RANK TURN LEFT INTO P522 TURN RIGHT INTO N2 PASS PONGOLA, PIET RETIEF, ERMELO JOIN N17 TURN RIGHT INTO R29 PASS BETHAL TRICHARD, KINROSS, LEANDRA JOIN R51 PAUL KRUGER HOUFWEG, TURN LEFT INTO R21 VOORTREKKER PASS BENONI TURN LEFT INTO R21 UP TO GERMISTONE TAXI RANK AND RETURN USING THE SAME ROUTE WITH PASSENGERS.
12.34	KZPRERC2763906 - JOZINI TO NQUTSHINI
	FROM JOZINI TAXI RANK TURN LEFT INTO P522, TURN RIGHT INTO N2 TURN LEFT INTO ZULUNYANA THEN LEFT INTO R22, TURN RIGHT INTO D675 UP TO NQUTSHINI PICK AND DROP AND RETURN USING THE SAME ROUTE.
12.35	KZPRERC2763955 - JOZINI TO VRYHEID
	FROM JOZINI TAXI RANK TURN LEFT INTO P522, TURN RIGHT INTO N2, TURN LEFT INTO R69, TURN LEFT INTO R66 THEN TURN RIGHT AT TOTAL GARAGE UP TO VRYHEID TAXI RANK DROP OFF AND RETURN BACK WITH PASSENGERS USING THE SAME ROUTE.
12.36	KZPRERC2764053 - JOZINI TO KLERKDORP
	FROM JOZINI TAXI RANK TURN LEFT INTO P522, TURN RIGHT INTO N2 STRAIGHT TO PONGOLA, PIET RETIEF, ERMELO TURN RIGHT TO R23, TURN LEFT TO R21, TURN RIGHT TO R11, TURN LEFT TO MURRAY STREET, R29 TO BETHAL TURN LEFT TO R29 TRIOCHARD, KINROSE ALEXANDRA TURN LEFT TO R50, TURN RIGHT TO N17, TURN LEFT N3 TURN LEFT TO N12, TURN LEFT TO UNDERSON DROP OFF AND RETURN WITH PASSENGERS USING THE SAME ROUTE.
12.37	KZPRERC2764004 - JOZINI TO DURBAN
	FROM JOZINI TAXI RANK TURN LEFT INTO P522, TURN LEFT INTO N2 PASS MKHUZE, HLUHLUWE, MTUBATUBA, RICHARDS BAY TURN RIGHT TO EMPANGENI, MTHUNZINI, GINGINDLOVU, STANGER, UMHLALI, SHAKASKRAAL, TONGAAT, VERULAM, MOUNT EDGECOMBE, AVOCA TO DURBAN AND RETURN WITH PASSENGERS USING THE SAME ROUTE.
12.38	KZPRERC2764102 - JOZINI TO WELKOM
	FROM JOZINI TAXI RANK TURN LEFT INTO P522 TURN RIGHT INTO N2 STRAIGHT INTO PONGOLA, PIET RETIEF TURN RIGHT TO R23, TURN LEFT R21 THEN TURN RIGHT R11, TURN LEFT TO MURRAY STREET R29 TO BETHAL, TRICHARD, KINROSS, ALENDRA, DEVON, SPRING N17 TURN LEFT TO N3 THEN TURN LEFT TO N12 CALTONVILLE, POTCHEFSTROOM TO WELKOM TAXI RANK DROP OFF AND RETURN WITH PASSENGERS USING THE SAME ROUTE.
12.39	KZPRERC2764151 - JOZINI TO NDONSA
	FROM JOZINI TAXI RANK TURN RIGHT INTO P522 TURN RIGHT TO P449 PICK AND DROP AND RETURN USING THE SAME ROUTE PICK AND DROP.
12.40	KZPRERC2764249 - JOZINI TO EKUKHANYENI
	FROM JOZINI TAXI RANK TURN RIGHT INTO P522, TURN LEFT INTO P443 STRAIGHT UP TO BHAMBANANA TURN RIGHT TO D1842 PICK AND DROP AND RETURN ON THE SAME ROUTE.
12.41	KZPRERC2764298 - JOZINI TO EMANYISENI
	FROM JOZINI TAXI RANK TURN RIGHT INTO P522 TURN LEFT INTO P443 TO D1841 MANYISENI CLINIC AND RETURN WITH THE SAME ROUTE PICK AND DROP.
12.42	KZPRERC2764347 - JOZINI TO BHAMBANANI
	FROM JOZINI TAXI RANK TURN RIGHT INTO P522 STRAIGHT TURN LEFT INTO P443 BHAMBANANI THEN RIGHT INTO D2375 UP TO BHAMBANANI PICK AND DROP AND RETURN WITH PASSENGERS USING THE SAME ROUTE.
12.43	KZPRERC2764396 - JOZINI TO JOZINI MALL
	FROM JOZINI TAXI RANK TURN RIGHT INTO P522 THEN TURN RIGHT ON THE T-JUNCTION STRAIGHT UP TO JOZINI MALL TAXI RANK PICK AND DROP AND RETURN USING THE SAME ROUTE.
12.44	KZPRERC2764445 - JOZINI TO MBOZA
	FROM JOZINI TAXI RANK TURN RIGHT INTO P522 TURN RIGHT INTO JOZINI MALL ROAD PASS MALL, TURN LEFT INTO P1834 STRAIGHT PASS MJINDI FARM GO STRAIGHT UP TO MBOZA PICK AND DROP AND RETURN USING THE SAME ROUTE.
12.45	KZPRERC2764494 - JOZINI TO MSIYANE
	FROM JOZINI TAXI RANK TURN RIGHT INTO P522 STRAIGHT THEN TURN LEFT INTO D850 UP TO MSIYANE PICK AND DROP AND RETURN WITH PASSENGERS USING THE SAME ROUTE.
12.46	KZPRERC2764200 - JOZINI TO MABUYAKHULU
	FROM JOZINI TAXI RANK TURN RIGHT INTO P522 TURN LEFT TO P443 TO MABUYAKHULU PICK AND DROP AND RETURN ON THE SAME ROUTE.
12.47	KZPRERC2763367 - JOZINI TO HLABISA
	FROM JOZINI TAXI RANK TURN LEFT INTO P522, TURN LEFT INTO N2 THEN TURN RIGHT INTO P450 UP TO HLABISA TAXI RANK DROP OFF AND RETURN WITH PASSENGERS USING THE SAME ROUTE.



LGKZNG07-2022-MAY

REGION: ALL

Application Number: APP0140454

3) Applicant: JZ HLOBO ID NO. 5910160937087

Association: BEREA LONG DISTANCE T.O.A

Existing Licence Holder: NOT APPLICABLE **ID NO.** NOT APPLICABLE 5)

Type of application: NEW OPERATING LICENCE 7)

Vehicle Type: MINIBUS 9)

11) Region: DURBAN CENTRAL

Gazette Number: LGKZNG07-2022-MAY 2)

Applicant Address: 4) 33 BONIFACE AVENUE WOODLANDS MOUNT CLAIR **DURBAN SOUTH** KWA-ZULU NATAL

4004

Existing Licence Holder Address: 6) NOT APPLICABLE

Operating Licence Number: LGKZN1303000144 8)

1 X 15 (SEATED) + 0 (STANDING) 10)

21004R320AEU10053299 - DURBAN TO EAST LONDON FROM APPROVED TAXI RANK IN BROOK STREET, LEFT INTO THEATRE LANE, RIGHT INTO WEST STREET, RIGHT INTO BROAD STREET, RIGHT INTO SMITH STREET, LEFT INTO M4 / SOUTHERN FREEWAY, LEFT INTO M2, JOIN R56, TURN RIGHT TO WIMPY AND JOIN M2, PASSING MT. AYLIFF, MT. FRERE, QUMBU, TSOLO JUNCTION INTO MTATA, IDUTYWA, BUTTERWORTH, EAST LONDON.

NO PICKING UP OF PASSENGERS ALONG THE WAY

OUTBOUND

FROM APPROVED TAXI RANK IN EAST LONDON, PASSING TOWARDS BUTTERWORTH, IDUTYWA INTO MTATA, INTO MT. FRERE, INTO AYLIFF AND JOIN N2 TOWARDS WIMPY, JOIN R56 AND INTO N2 JOINING SOUTHERN FREEWAY (M4) AND PROCEED TO APPROVED TAXI RANK IN THEATRE LANE, DIRECT AND RETURN

12.2 2206LS22024E10053285 - DURBAN TO KOKSTAD

INBOUND:

FROM APPROVED TAXI RANK IN BROOK STREET (THEATRE LANE), RIGHT INTO WEST STREET, RIGHT INTO BROAD STREET, RIGHT INTO SMITH STREET, LEFT INTO M4 / JOINING SOUTHERN FREEWAY, LEFT INTO M2, JOIN R56 INTO HOPE STREET, TURN RIGHT INTO DOWER STREET, KOKSTAD TAXI RANK

NO PICKING OF PASSENGERS ALONG THE WAY

OUTROUND:

TO APPROVED TAXI RANK IN KOKSTAD, INTO DOWER STREET, INTO HOPE STREET (1866), JOIN N2, INTO SOUTHERN FREEWAY (M4) AND PROCEED TO APPROVED TAXI RANK AT BROOK STREET (THEATRE LANE), DIRECT AND RETURN.

2206LS22019O10053288 - DURBAN TO MATATIELE 12.3

FROM APPROVED TAXI RANK IN BROOK STREET, LEFT INTO THEATRE LANE, RIGHT INTO WEST STREET, RIGHT INTO BROAD STREET, RIGHT INTO VICTORIA EMBANKMENT, LEFT M4, LEFT INTO N2 AGAIN JOINING R56, RIGHT TO WIMPY, PROCEED TO KOKSTAD (HOPE STREET), LEFT INTO MATATIELE TAXI RANK.

NO PICKING OF PASSENGERS ALONG THE WAY

OUTBOUND

FROM APPROVED TAXI RANK IN MATATIELE, PROCEED TO KOKSTAD (HOPE STREET), PROCEED TOWARDS WIMPY, JOIN 66 AND INTO N2 JOINING SOUTHERN FREEWAY (M4) AND PROCEED TO APPROVED TAXI RANK AT THEATRE LANE, DIRECT AND RETURN.

12.4 2206LS2206LS00053291 - DURBAN TO MOUNT FRERE

FROM APPROVED TAXI RANK IN BROOK STREET (THEATRE LANE), RIGHT INTO WEST STREET, RIGHT INTO BROAD STREET, RIGHT INTO SMITH STREET, LEFT INTO M4 / SOUTHERN FREEWAY, LEFT INTO M2, JOIN R56, TURN RIGHT TO WIMPY AND JOIN N2, PROCEED TO MOUNT FRERE.

FROM APPROVED TAXI RANK IN MOUNT FRERE, JOIN N2 TOWARDS WIMPY, JOIN R56 AND INTO N2, JOINING SOUTHERN FREEWAY (M4) AND PROCEED TO APPROVED TAXI RANK IN BROOK STREET (THEATRE LANE), DIRECT AND RETURN.

2206LS3202OR10053296 - DURBAN TO BUTTERWORTH 12.5

INBOUND:

FROM APPROVED TAXI RANK IN BROOK STREET (THEATRE LANE), RIGHT INTO WEST STREET, RIGHT INTO BROAD STREET, RIGHT INTO SMITH STREET, LEFT INTO M4 / SOUTHERN FREEWAY, LEFT INTO M2, JOIN R56, TURN RIGHT TO WIMPY, JOIN R2, PASSING MT. AYLIFF, MR. FRERE, QUMBU, TSOLO JUNCTION INTO MTATA, IDUTYWA, BUTTERWORTH.

NO PICKING OF PASSENGERS ALONG THE WAY

FROM APPROVED TAXI RANK IN BUTTERWORTH, INTO INDUTYWA, INTO MT. FRERE, INTO MT. AYLIFF, JOIN & TOWARDS WIMPY, JOIN F66 AND INTO N2 JOINING SOUTHERN FREEWAY (M4) AND PROCEED TO APPROVED TAXI RANK IN BROOK STREET (THEATRE LANE), DIRECT AND RETURN.

2206LS2206LS00053297 - DURBAN TO KING WILLIAMSTOWN 12.6

INDOUND.
FROM APPROVED TAXI RANK IN BROOK STREET, LEFT INTO THEATRE LANE, RIGHT INTO WEST STREET, RIGHT INTO BROAD STREET, RIGHT INTO SMITH STREET, LEFT INTO M. PROCEED TO MT. AYLIFF, MT. FRERE, QUMBU, TSOLO JUNCTION INTO MTATA, IDUTYWA, BUTTERWORTH, TURN RIGHT TO KOMGA, INTO KING WILLIAMSTOWN.

NO PICKING OF PASSENGERS ALONG THE WAY

OUTBOUND

FROM APPROVED TAXI RANK IN KING WILLIAMSTOWN, INTO KOMGA, INTO BUTTERWORTH, IDUTYWA, PROCEED TO MT. FRERE, AND INTO MT. AYLIFF JOIN N2, TOWARDS WIMPY, JOIN R56 AND INTO N2 JOINING SOUTHERN FREEWAY (M4) AND PROCEED TO APPROVED TAXI RANK IN THEATRE LANE, DIRECT AND RETURN.



GAZETTE LGKZNG07-2022-MAY

REGION: ALL

12.7	2206LS32030P10053305 - DURBAN TO QUMBU
	FROM BEREA RANK, JOIN WEST STREET, TURN TO BROAD STREET, SMITH STREET, TURN RIGHT JOIN SOUTH COAST 12, STRAIGHT TO PORT SHEPSTONE FREEWAY, JOIN KOKSTAD ROAD, TURN LEFT MOUNT AYLIFF, MOUNT FRERE AND ENTER QUMBU TAXI RANK AND RETURN (DROP OFF ONLY).
12.8	2206LS3202US10053283 - DURBAN TO UMTATA
	INBOUND: FROM APPROVED TAXI RANK IN BROOK STREET (THEATRE LANE), RIGHT INTO WEST STREET, RIGHT INTO BROAD STREET, RIGHT INTO SMITH STREET, LEFT INTO M4, JOINING SOUTHERN FREEWAY, LEFT INTO M2, JOIN R56, TURN RIGHT TO WIMPY AND JOIN M2, PASSING MOUNT AYLIFF, MOUNT FRERE, QUMBU, TSOLO JUNCTION INTO BRIDGE ROAD UMTATA.
	NO PICKING OF PASSENGERS ALONG THE WAY
	OUTBOUND: FROM APPROVED TAXI RANK IN UMTATA, JOIN 12 INTO PORT SHEPSTONE AND JOIN 12 INTO DURBAN JOINING SOUTHERN FREEWAY (M4) AND PROCEED TO APPROVED TAXI RANK AT BROOK STREET (THEATRE LANE), DIRECT AND RETURN.
12.9	2206LS2206LS00053294 - DURBAN TO MOUNT FLETCHER.
	INBOUND: FROM APPROVED TAXI RANK IN BROOK STREET (THEATRE LANE), RIGHT INTO WEST STREET, LEFT INTO RUSSELL STREET, LEFT JOIN 18 (PIETERMARITZBURG FREEWAY), JOIN R56, RICHMOND PASS IXOPO, UMZIMKULU, RIGHT TO WIMPY INTO KOKSTAD, CEDARVILLE MATATIELE INTO FLETCHER
	NO PICKING UP OF PASSENGERS ALONG THE WAY
	OUTBOUND: FROM APPROVED TAXI RANK IN MOUNT FLETCHER, INTO MATATIELE, INTO CEDARVILLE, INTO UMZIMKULU, INTO IXOPO TOWARDS RICHMOND, JOIN R56 AND INTO N3, INTO RUSSELL STREET AND PROCEED TOWARDS APPROVED TAXI RANK IN THEATRE LANE, DIRECT AND RETURN
12.10	2206LS2206LS00053313 - DURBAN TO TSOLO.
	FROM BEREA RANK, JOIN WEST STREET TURN TO BROAD STREET, SMITH STREET TURN RIGHT, JOIN SOUTH COAST N2, STRAIGHT TO PORT SHEPSTONE FREEWAY, JOIN KOKSTAD ROAD, TURN LEFT PASS MOUNT ALYIFF, MOUNT FRERE, QUMBU AND ENTER TSOLO AND RETURN (DROP OFF ONLY).



LGKZNG08-2022-MAY REGION: ALL

	Province of KwaZulu-Natal		REGION. ALE		
1)	Application Number: APP0088693	2)	Gazette Number: LGKZNG08-2022-MAY		
3)	Applicant: MT FAKUDE ID NO. 5605265652082 Association: MASIBAMBISANE TAXI OWNERS ASSOCIATION	4)	Applicant Address: P.O. BOX 158 MKUZE		
5)	Existing Licence Holder: NOT APPLICABLE ID NO. NOT APPLICABLE	6)	3965 Existing Licence Holder Address: NOT APPLICABLE		
7)	Type of application: ADD AUTHORISATIONS/ROUTES	8)	Operating Licence Number: LGKZN0603000327		
9)	Vehicle Type: MINIBUS	10)	1 X 15 (SEATED) + 0 (STANDING)		
11)	Region: UMKHANYAKUDE				
12.1	KZPRERC2762240 - JOZINI TO MBAZWANA				
	FROM JOZINI TAXI RANK TO MBAZWANA TURN RIGHT INTO P444, TURN SAME ROUTE.	RIGHT INTO	P444 TO MBAZWANA AND RETURN, PICK AND DROP USING THE		
12.2	KZPRERC2762289 - JOZINI TO MSELENI				
	FROM JOZINI TAXI RANK TO MSELENI TURN RIGHT INTO P444 TO MSELE ROUTE.	ENI D1885 P	ICK AND DROP AND RETURN, PICK AND DROP USING THE SAME		
12.3	KZPRERC2762338 - JOZINI TO KWAJOBE				
	FROM JOZINI TAXI RANK TO KWAJOBE TURN RIGHT INTO P444 TURN RI OFF USING THE SAME ROUTE.	GHT INTO D	820 TO KWAJOBE PICK AND DROP AND RETURN BACK AND DROP		
12.4	KZPRERC2762387 - JOZINI TO GUJINI				
	FROM JOZINI TAXI RANK TO GUJINI TURN RIGHT INTO A1138 GUJINI PIC	K AND DROI	P AND RETURN USING THE SAME ROUTE.		
12.5	KZPRERC2762436 - JOZINI TO MHLEKAZI		U EVATUANO DETUDU ON TUE CAME DOUTE DICK AND DOOD		
12.6	FROM JOZINI TAXI RANK TO MHLEKAZI MKUZE P-2-8 TURN LEFT INTO D KZPRERC2762485 - JOZINI TO VELAKUKHANYA	1887 TO MH	LEKAZI AND RETURN ON THE SAME ROUTE PICK AND DROP.		
12.0	FROM JOZINI TAXI RANK TO VELAKUKHANYA MKUZE NZ TURN LEFT INT TURN RIGHT INTO A1153 TO VELAKUKHANYA AND RETURN PICK AND D				
12.7	KZPRERC2762534 - JOZINI TO TSHANENI				
	FROM JOZINI TAXI RANK TO TSHANENI P2-8 TURN RIGHT INTO P236 TUI SAME ROUTE.	RN LEFT INT	O D1823 TO MAVELA PICK AND DROP AND RETURN USING THE		
12.8	KZPRERC2762583 - JOZINI TO MAVELA				
	FROM JOZINI TAXI RANK TO MAVELA STORE F2-8 TURN RIGHT INTO P23 DROP ON THE SAME ROUTE.	36 TURN LEF	FT INTO K1823 TO MAVELA PICK AND DROP AND RETURN PICK AND		
12.9	KZPRERC2762632 - JOZINI TO PONGOLA				
	FROM JOZINI TAXI RANK TO PONGOLA TURN LEFT FROM TAXI RANK ST RETURN USING THE SAME ROUTE.	TRAIGHT AN	D TURN RIGHT INTO 12 TO PONGOLA TOWN PICK AND DROP AND		
12.10	JOZINI TO KWASIKHEMELELE				
	FROM JOZINI TAXI RANK TO KWASIKHEMELELE JOZINI № TURN RIGHT KWASIKHEMELELE PICK AND DROP AND RETURN USING THE SAME RO		RIGHT INTO P449 LEFT D9 TURN D1834 AND GO STRAIGHT TO		
12.11	KZPRERC2762730 - JOZINI TO EKUHLEHLENI				
	FROM JOZINI TAXI RANK TO EKUHLEHLENI JOZINI N2 TURN RIGHT P522 CLINIC PICK AND DROP AND RETURN USING THE SAME ROUTE.	2 BHAMBANA	NA TURN LEFT P443 TO D1841 TURN LEFT TO D1911 EKUHLEHLENI		
12.12	KZPRERC2762779 - JOZINI TO MANYISENI				
	FROM JOZINI TAXI RANK TO MANYISENI CLINIC JOZINI № TURN RIGHT AND DROP AND RETURN USING THE SAME ROUTE.	AT BHAMBA	NANA TURN LEFT INTO P443 TO D1841 TO MANYISENI CLINIC PICK		
12.13	KZPRERC2762828 - JOZINI TO INGWAVUMA				
	FROM JOZINI TAXI RANK TO INGWAVUMA JOZINI № TURN RIGHT INTO P522 BHAMBANANA TURN LEFT INTO P443 TO INGWAVUMA PICK AND DROP AND RETURN USING THE SAME ROUTE.				
	JOZINI TO INGWAVUMA (ALTERNATIVE)				
	FROM JOZINI TAXI RANK TURN RIGHT INTO P522 TURN RIGHT INTO P522 TURN LEFT INTO D850 TURN LEFT INTO D1837 TO INGWAVUMA PICK AND DROP AND RETURN USING THE SAME ROUTE.				
12.14	KZPRERC2762877 - JOZINI TO NDUMO				
	FROM JOZINI TAXI RANK TURN RIGHT INTO P522 BHAMBANANA TURN R RETURN WITH PASSENGERS ON THE SAME ROUTE.	RIGHT INTO I	P443 TURN LEFT INTO P435 UP TO NDUMO PICK AND DROP AND		
12.15	KZPRERC2762926 - JOZINI TO HLUHLUWE				

FROM JOZINI TAXI RANK TURN LEFT SRAIGHT WITH JOZINI ROAD AND ON N2 TURN LEFT STRAIGHT TO HLUHLUWE TAXI RANK AND RETURN WITH PASSENGERS USING THE SAME ROUTE.



LGKZNG08-2022-MAY REGION: ALL

12.16	KZPRERC2762975 - JOZINI TO MTUBATUBA
	FROM JOZINI TO MTUBATUBA TAXI RANK USING EAGLE TURN LEFT ON Nº TURN LEFT INTO R102 TO MTUBATUBA AND RETURN WITH PASSENGER USING THE SAME ROUTE.
12.17	KZPRERC2763024 - JOZINI TO EMPANGENI
	FROM JOZINI TAXI RANK TURN LEFT INTO P522 TURN LEFT INTO N2 STRAIGHT PASS HLUHLUWE, MTUBATUBA STRAIGHT THEN TURN RIGHT INTO P475 STRAIGHT AND TURN LEFT INTO MAIN ROAD THEN TURN RIGHT INTO TANNER ROAD UP TO B-RANK TAXI RANK AND RETURN WITH PASSENGERS USING THE SAME ROUTE.
12.18	KZPRERC2763073 - JOZINI TO MKHUZE
	FROM JOZINI TAXI RANK LEFT INTO N2 TAKE LEFT INTO KINGFISH LEFT INTO KLEBE UP TO MKHUZE TAXI RANK AND RETURN WITH PASSENGERS USING THE SAME ROUTE.
12.19	KZPRERC2763122 - JOZINI TO KWANGWANASE
	FROM JOZINI TAXI RANK TURN RIGHT INTO P522 IN T-JUCTION TURN RIGHT INTO P443 STRAIGHT TO KWANGWANASE TAXI RANK AND RETURN WITH PASSENGERS USING THE SAME ROUTE.
12.20	KZPRERC2763171 - JOZINI TO CALTONVILLE
	FROM JOZINI TAXI RANK TURN LEFT INTO P522, TURN RIGHT INTO N2 STRAIGHT PASS PONGOLA STRAIGHT PASS PIET RITIEF PASS ERMELO JOIN N7 TURN RIGHT INTO N3 STRAIGHT, TURN LEFT INTO R29 STRAIGHT PASS KLERSDORP THEN TURN RIGHT INTO R23 UP TO CARLTONVILLE AND RETURN WITH PASSENGERS USING THE SAME ROUTE.
12.21	KZPRERC2763220 - JOZINI TO JOHANNESBURG
	FROM JOZINI TAXI RANK TURN LEFT INTO P522 TURN RIGHT INTO N2 STRAIGHT INTO PONGOLA, PIET RETIEF TURN RIGHT TO R23, TURN LEFT TO MURRAY STREET R29 TO BETHAL, TRICHARD, KINROSE DEVON SPRINGS, TURN RIGHT R51, PAUL KRUGER HOOFWEG, TURN LEFT TO VOORTREKKER TO BENONI RANK, TURN LEFT TO R21 TO BOKSBURG TURN RIGHT TO R29, OR ERMELO, JOIN N17 STRAIGHT THEN TURN RIGHT INTO N3 STRAIGHT, TURN RIGHT INTO M2, TURN LEFT INTO RISSIK AND THEN TURN RIGHT DEVILLIERS TO PARK CITY AND RETURN OR TURN TO JOE SLOVO TURN LEFT TO WOLMARANE TURN LEFT HARRISSON TURN LEFT DEVILLIERS TO PARK CITY AND RETURN WITH PASSENGERS.
	JOZINI TO JOHANNESBURG (ALTERNATIVE)
	FROM JOZINI TAXI RANK TURN LEFT INTO P522 TURN RIGHT INTO N2 STRAIGHT INTO PONGOLA, PIET RETIEF TURN RIGHT TO R23, TURN LEFT R21 THEN TURN RIGHT R11, TURN LEFT TO MURRAY STREET R29 TO BETHAL, TRICHARD, KINROSE ALENDRA AND SPRINGS N17 TURN RIGHT VYFDELAAN R29, TURN RIGHT R51PAUL KRUGER HOOFWEG TURN LEFT TO BENONI R29 TURN LEFT TO VOORTREKKER STRAIGHT TO BENONI TAXI RANK TURN TO PIANTATION STREET M2, TURN LEFT TO RISSIK TURN RIGHT DEVILLIES TO PARK CITY IN JOHANNESBURG OR TURN LEFT JOE SLOVO, TURN LEFT TO WOLMARNE AND TURN LEFT HARRISSION TO DE VILLIES TO PARK CITY IN JOHANNESBURG AND RETURN WITH PASSENGERS USING THE SAME ROUTES.
12.22	KZPRERC2763269 - JOZINI TO ULUNDI
	FROM JOZINI TAXI RANK TURN LEFT INTO P522 TURN LEFT INTO N2 THEN TURN RIGHT INTO R618, TURN RIGHT INTO R66 STRAIGHT AND TURN RIGHT AGAIN IN PRINCESS MAGOGO UP TO ULUNDI TAXI RANK DROP OFF AND RETURN WITH PASSENGERS USING THE SAME ROUTE.
12.23	KZPRERC2763318 - JOZINI TO NONGOMA
	FROM JOZINI TAXI RANK TURN LEFT INTO P522, TURN LEFT ON N2 THEN TURN RIGHT INTO R618, TURN RIGHT INTO R66 UP TO NONGOMA TAXI RANK DROP OFF AND RETURN WITH PASSENGERS USING THE SAME ROUTE.
12.24	KZPRERC2763416 - JOZINI TO GOLELA
	FROM JOZINI TAXI RANK TURN LEFT INTO P522, TURN RIGHT INTO N2 AND TURN RIGHT INTO NO NAME ROAD GRAVELL ROAD UP TO GOLELA AND RETURN USING THE SAME ROUTE.
12.25	KZPRERC2763465 - JOZINI TO STANGER
	FROM JOZINI TAXI RANK TURN LEFT INTO P522, TURN RIGHT INTO N2 STRAIGHT THEN TURN LEFT INTO NO NAME ROAD AND TURN LEFT INTO STANGER UP TO STANGER TAXI RANK AND RETURN WITH PASSENGERS USING THE SAME ROUTE.
12.26	KZPRERC2763514 - JOZINI TO MABIBI
	FROM JOZINI TAXI RANK TURN RIGHT INTO P532, TURN RIGHT INTO P449 AND TURN LEFT INTO D9, TURN RIGHT INTO 1850 UP TO MABIBI AND RETURN USING THE SAME ROUTE.
12.27	KZPRERC2763563 - JOZINI TO EBUHLENI
	FROM JOZINI TAXI RANK TURN LEFT INTO P522 TURN LEFT INTO N2 THEN TURN LEFT INTO R618, TURN LEFT INTO D180, TURN RIGHT INTO D240, TURN RIGHT D1812 PICK AND DROP UP TO EBUHLENI AND RETURN USING THE SAME ROUTE.
12.28	KZPRERC2763808 - JOZINI TO MKHONJENI
	FROM JOZINI TAXI RANK TURN RIGHT INTO P522, TURN RIGHT INTO P449 THEN TURN LEFT INTO D9 STRAIGHT UP TO MKHONJANENI PICK AND DROP AND RETURN BACK WITH PASSENGERS.
12.29	KZPRERC2763759 - JOZINI TO MANABA
	FROM JOZINI TAXI RANK TURN RIGHT INTO P522 TURN RIGHT INTO P449 THEN TURN LEFT INTO D9, TURN RIGHT INTO D1850 TURN RIGHT INTO D1882 UP TO MANABA PICK AND DROP AND RETURN USING THE SAME ROUTE AND RETURN WITH PASSENGERS.
12.30	KZPRERC2763710 - JOZINI TO BIVA KLEBE
L	FROM JOZINI TAXI RANK TURN RIGHT INTO P522, TURN RIGHT INTO P449 THEN TURN LEFT INTO D9, TURN RIGHT INTO D21 AND GO STRAIGHT UP TO BIZA PICK AND DROP AND RETURN USING THE SAME ROUTE.
12.31	KZPRERC2763661 - JOZINI TO MANGQUNGUBEZANA
	FROM JOZINI TAXI RANK TURN LEFT INTO P522, TURN LEFT INTO N2 THEN TURN LEFT INTO KING FISH, TURN RIGHT INTO P2/8 AND THEN TURN LEFT INTO D1887 UP TO MANGQUNGUBEZANA PICK AND DROP AND RETURN USING THE SAME ROUTE WITH PASSENGERS.
12.32	KZPRERC2763612 - JOZINI TO MASHAVANE
	FROM JOZINI TAXI RANK TURN RIGHT INTO P522 GO STRAIGHT UP TO T-JUNCTION THEN TURN LEFT INTO P443, TURN RIGHT INTO P1842 UP TO MASHAVANA PICK AND DROP AND RETURN WITH PASSENGERS USING THE SAME ROUTE.



LGKZNG08-2022-MAY REGION: ALL

12.33	KZPRERC2763857 - JOZINI TO GERMISTON
	FROM JOZINI TAXI RANK TURN LEFT INTO P522 TURN RIGHT INTO N2 PASS PONGOLA, PIET RETIEF, ERMELO JOIN M17 TURN RIGHT INTO R29 PASS BETHAL TRICHARD, KINROSS, LEANDRA JOIN R51 PAUL KRUGER HOUFWEG, TURN LEFT INTO R21 VOORTREKKER PASS BENONI TURN LEFT INTO R21 UP TO GERMISTONE TAXI RANK AND RETURN USING THE SAME ROUTE WITH PASSENGERS.
12.34	KZPRERC2763906 - JOZINI TO NQUTSHINI
	FROM JOZINI TAXI RANK TURN LEFT INTO P522, TURN RIGHT INTO N2 TURN LEFT INTO ZULUNYANA THEN LEFT INTO P22, TURN RIGHT INTO D675 UP TO NQUTSHINI PICK AND DROP AND RETURN USING THE SAME ROUTE.
12.35	KZPRERC2763955 - JOZINI TO VRYHEID
	FROM JOZINI TAXI RANK TURN LEFT INTO P522, TURN RIGHT INTO N2, TURN LEFT INTO R69, TURN LEFT INTO R66 THEN TURN RIGHT AT TOTAL GARAGE UP TO VRYHEID TAXI RANK DROP OFF AND RETURN BACK WITH PASSENGERS USING THE SAME ROUTE.
12.36	KZPRERC2764053 - JOZINI TO KLERKDORP
	FROM JOZINI TAXI RANK TURN LEFT INTO P522, TURN RIGHT INTO N2 STRAIGHT TO PONGOLA, PIET RETIEF, ERMELO TURN RIGHT TO R23, TURN LEFT TO R21, TURN RIGHT TO R11, TURN LEFT TO MURRAY STREET, R29 TO BETHAL TURN LEFT TO R29 TRIOCHARD, KINROSE ALEXANDRA TURN LEFT TO R50, TURN RIGHT TO N17, TURN LEFT N3 TURN LEFT TO N12, TURN LEFT TO UNDERSON DROP OFF AND RETURN WITH PASSENGERS USING THE SAME ROUTE.
12.37	KZPRERC2764004 - JOZINI TO DURBAN
	FROM JOZINI TAXI RANK TURN LEFT INTO P522, TURN LEFT INTO N2 PASS MKHUZE, HLUHLUWE, MTUBATUBA, RICHARDS BAY TURN RIGHT TO EMPANGENI, MTHUNZINI, GINGINDLOVU, STANGER, UMHLALI, SHAKASKRAAL, TONGAAT, VERULAM, MOUNT EDGECOMBE, AVOCA TO DURBAN AND RETURN WITH PASSENGERS USING THE SAME ROUTE.
12.38	KZPRERC2764102 - JOZINI TO WELKOM
	FROM JOZINI TAXI RANK TURN LEFT INTO P522 TURN RIGHT INTO N2 STRAIGHT INTO PONGOLA, PIET RETIEF TURN RIGHT TO R23, TURN LEFT R21 THEN TURN RIGHT R11, TURN LEFT TO MURRAY STREET R29 TO BETHAL, TRICHARD, KINROSS, ALENDRA, DEVON, SPRING N17 TURN LEFT TO N3 THEN TURN LEFT TO N12 CALTONVILLE, POTCHEFSTROOM TO WELKOM TAXI RANK DROP OFF AND RETURN WITH PASSENGERS USING THE SAME ROUTE.
12.39	KZPRERC2764151 - JOZINI TO NDONSA
	FROM JOZINI TAXI RANK TURN RIGHT INTO P522 TURN RIGHT TO P449 PICK AND DROP AND RETURN USING THE SAME ROUTE PICK AND DROP.
12.40	KZPRERC2764249 - JOZINI TO EKUKHANYENI
	FROM JOZINI TAXI RANK TURN RIGHT INTO P522, TURN LEFT INTO P443 STRAIGHT UP TO BHAMBANANA TURN RIGHT TO D1842 PICK AND DROP AND RETURN ON THE SAME ROUTE.
12.41	KZPRERC2764298 - JOZINI TO EMANYISENI
	FROM JOZINI TAXI RANK TURN RIGHT INTO P522 TURN LEFT INTO P443 TO D1841 MANYISENI CLINIC AND RETURN WITH THE SAME ROUTE PICK AND DROP.
12.42	KZPRERC2764347 - JOZINI TO BHAMBANANI
	FROM JOZINI TAXI RANK TURN RIGHT INTO P522 STRAIGHT TURN LEFT INTO P443 BHAMBANANI THEN RIGHT INTO D2375 UP TO BHAMBANANI PICK AND DROP AND RETURN WITH PASSENGERS USING THE SAME ROUTE.
12.43	KZPRERC2764396 - JOZINI TO JOZINI MALL
	FROM JOZINI TAXI RANK TURN RIGHT INTO P522 THEN TURN RIGHT ON THE T-JUNCTION STRAIGHT UP TO JOZINI MALL TAXI RANK PICK AND DROP AND RETURN USING THE SAME ROUTE.
12.44	KZPRERC2764445 - JOZINI TO MBOZA
	FROM JOZINI TAXI RANK TURN RIGHT INTO P522 TURN RIGHT INTO JOZINI MALL ROAD PASS MALL, TURN LEFT INTO P1834 STRAIGHT PASS MJINDI FARM GO STRAIGHT UP TO MBOZA PICK AND DROP AND RETURN USING THE SAME ROUTE.
12.45	KZPRERC2764494 - JOZINI TO MSIYANE
	FROM JOZINI TAXI RANK TURN RIGHT INTO P522 STRAIGHT THEN TURN LEFT INTO D850 UP TO MSIYANE PICK AND DROP AND RETURN WITH PASSENGERS USING THE SAME ROUTE.
12.46	KZPRERC2764200 - JOZINI TO MABUYAKHULU
	FROM JOZINI TAXI RANK TURN RIGHT INTO P522 TURN LEFT TO P443 TO MABUYAKHULU PICK AND DROP AND RETURN ON THE SAME ROUTE.
12.47	KZPRERC2763367 - JOZINI TO HLABISA
	FROM JOZINI TAXI RANK TURN LEFT INTO P522, TURN LEFT INTO N2 THEN TURN RIGHT INTO P450 UP TO HLABISA TAXI RANK DROP OFF AND RETURN WITH PASSENGERS USING THE SAME ROUTE.



REGION: ALL

LGKZNG08-2022-MAY

1)	Application Number: APP0137093	2)	Gazette Number: LGKZNG08-2022-MAY	
3)	Applicant: SI DUNGE ID NO. 8203300533082 Association: KRANSKOP TAXI ASSOCIATION	4)	Applicant Address: P O BOX 174 KRANSKOP 3268	
5)	Existing Licence Holder: SB SIBIYA ID NO. 7308315368084	6)	Existing Licence Holder Address: P O BOX 204 KRANSKOP KWA-ZULU NATAL 3268	
7)	Type of application: DECEASED TRANSFER AND NEW OPERATING LICENCE	8)	Operating Licence Number: LGKZN0203000332	
9)	Vehicle Type: MINIBUS	10)	1 X 14 (SEATED) + 0 (STANDING)	
11)	Region: UMGUNGUNDLOVU			
12.1	2207KA22027Q10054167 - KRANSKOP TO STANGER AND RETURN.			
	FROM KRANSKOP TAXI RANK TO ALWYN STREET AND TURN TO MAIN ROAI STANGER AT STANGER R74 TURN RIGHT KINGSHAKA ROAD AND LEFT LINK STANGER TAXI RANK AND RETURN.			
12.2	2207KA2207KA00054169 - KRANSKOP TO MAPHUMALO AND RETURN.			
	FROM KRANSKOP TAXI RANK JOIN ALWYN STREET AND RIGHT MAIN ROAD, FROM MAIN ROAD TURN LEFT R'4 PASS KWAMXHOSA RANK PICK AND DROP RIGHT TO KWAMAPHUMALO. FROM R74 TURN RIGHT D893 TO MAPHUMALO TAXI RANK AND RETURN.			
12.3	2207KA2206LS10054162 - KRANSKOP TO DURBAN AND RETURN:			
	FROM KRANSKOP TAXI RANK TURN RIGHT TO ALWYN STREET, FROM ALW STANGER. FROM STANGER JOIN NZ STRAIGHT TO DURBAN FROM NZ TURN ROAD AND TURN RIGHT TO LEOPOLD ROAD FROM THERE TO M13 BEREA, NORTH COAST ALICE STREET TO YMCA RANK IN DURBAN AND RETURN.	LEFT TO	O M41 AND TURN LEFT TO M4, JOIN M17 FROM M4 TO UMNGENI	
12.4	2207KA2207XJ10054164 - KRANSKOP TO EMPANGENI AND RETURN			
	FROM KRANSKOP TAXI RANK TO ALWYN STREET TURN RIGHT TO MAN RO, P110, TURN LEFT TO R102, FROM P110 STRAIGHT TO GINGINDLOVU AND LE RAIL TAXI RANK OFF LOAD AND CONTINUE TO EMPANGENI TOP RANK, FRO ROAD TO MAXWELL STREET AND THEN TURN LEFT TO BYNNE STREET AN	FT R66 T OM EMPA	TO RIGHT R102 AGAIN STRAIGHT TO EMPANGENI, AT EMPANGENI AMGENI RAIL TAXI RANK TURN RIGHT TO TANNER ROAD TO MAIN	
12.5	2207KA2202C700054172 - KRANSKOP TO GREYTOWN. FROM KRANSKOP TA MAIN ROAD AND TURN RIGHT R74 STRAIGHT TO GREYTOWN FROM DURBASTREET TO GREYTOWN TAXI RANK AND RETURN.			
12.6	2202C722068T10054174 - KRANSKOP TO PIETERMARITZBURG AND RETURN			
	FROM KRANSKOP TAXI RANK TURN RIGHT ALWYN STREET AND JOIN MAIN ROAD, FROM MAIN ROAD TURN RIGHT R4 AND THEN TURN LEFT AHERNS R33 TO LEFT MISPAH R33 DELIVER PASSENGERS TO PIETERMARITZBURG ON R33 ROAD, PICK AND DROP NEW HANOVER, MPOLWENI UNTIL PIETERMARITZBURGIN CHURCH STREET AND DELIVER THE PASSENGERS TOWN TO MASUKWANA TAXI ASSOCIATION AND RETURN.			
12.7	2207KA2207EP10054176 - KRANSKOP TO NKANDLA AND RETURN. FROM KRANSKOP TAXI RANK TURN RIGHT ALWYN STREET AND LEFT TO MAIN ROAD FROM MAIN ROAD TURN LEFT P162 PICK AND DROP MAKHABELENI , DOLWANE AND NSUZE AREA TO NKANDLA TURN RIGHT HADEBE STREET THEN RIGHT TO NKANDLA TAXI RANK AND RETURN.			
12.8	2207KA2207KA00054178 - KRANSKOP TO NTUNJAMBALI AND RETURN.			
	FROM KRANSKOP TAXI RANK TURN RIGHT ALWYN STREET TO MAIN ROAD, TURN LEFT TO MAIN ROAD STRAIGHT TO 1338 NTUNJAMBILI RANK PICK AND DROP AND RETURN.			
12.9	2207KA2207KA00054180 - KRANSKOP TO NDONDONDWANE AND RETURN			

FROM KRANSKOP TAXI RANK TURN RIGHT ALWYN STREET AND THEN TO MAIN ROAD , TAKE LEFT FROM ALWYN AND PASS NTUNJAMBILI TO NDONDONWANE TAXI RANK USING D881 AND RETURN - PICK AND DROP.



LGKZNG08-2022-MAY

REGION: ALL

Application Number: APP0139014

Applicant: LJ SHIBASE ID NO. 7107295391086 Association: NOT AVAILABLE 3)

Existing Licence Holder: NOT APPLICABLE **ID NO.** NOT APPLICABLE 5)

Type of application: NEW OPERATING LICENCE

Vehicle Type: OTHER

11) Region: ETHEKWENI AND ILEMBE

Gazette Number: LGKZNG08-2022-MAY 2)

Applicant Address: 4) 56 ST GEORGES STREET DURBAN

Existing Licence Holder Address: NOT APPLICABLE 6)

Operating Licence Number: 1261929 8)

1 X 6 (SEATED) + 0 (STANDING) 10)

KZPRERC2866316 - FROM TAXI RANK NO.52 SITUATED WITHIN THE MAGISTERIAL DISTRICT OF DURBAN TO POINTS WITHIN A RADIUS OF 50 (FIFTY) KILOMETRES THEREFROM AND RETURN TO TAXI RANK NO.52. 12.1



LGKZNG08-2022-MAY

REGION: ALL

1) Application Number: APP0139034

3) Applicant: L MKHIZE ID NO. 5006270346085

Association: CATOR-MANOR TAXI ASSOCIATION

5) Existing Licence Holder: NOT APPLICABLE ID NO. NOT APPLICABLE

7) Type of application: NEW OPERATING LICENCE

9) Vehicle Type: MINIBUS TAXI

11) Region: DURBAN CENTRAL

2) Gazette Number: LGKZNG08-2022-MAY

4) Applicant Address: 159 GLEN ROAD WOODLANDS

6) Existing Licence Holder Address:

NOT APPLICABLE

8) Operating Licence Number: LKNKZN0131332

10) 1 X 9-16 (SEATED) + 0 (STANDING)

12.1 21004R21004R00047727 - CATO MANOR TO DURBAN

ROUTE 2

INWARD JOURNEY

FROM RANK NO. 70 (DURBAR ROAD) CATO MANOR TO DURBAN (VICTORIA STREET TAXI STOP)

FROM RANK NO.70 ON DURBAR ROAD, ALONG DUNBAR ROAD, RIGHT INTO WIGGINS ROAD, LEFT INTO BELLAIR ROAD, RIGHT INTO JAN SMUTS HIGHWAY, LEFT INTO BRICKFIELD ROAD, LEFT INTO RANDLES ROAD, LEFT INTO AN ONRAMP TO THE WESTERN FREEWAY (N), EASTBOUND, ALONG THE N3, LEFT INTO AN OFF-RAMP T BEREA ROAD NORTH, RIGHT INTO BOTANIC GARDENS ROAD, LEFT INTO BEREA ROAD SOUTH, INTO BEREA ROAD INTO WEST STREET LEFT INTO FILED STREET LEFT INTO QUEENS STREET RIGHT INTO VICTORIA STREET TO THE END OF POINT ON VICTORIA STREET OPPOSITE SOLDIERS WAY BUS RANK.

ALTERNATIVE - ROUTE

FROM RANK NO.70 ON DUNBAR ROAD ALONG DUNBAR ROAD, LEFT INTO BOOTH ROAD INTO FRANCOIS ROAD, LEFT INTO UMBILO ROAD (RIGHT INTO BEREA ROAD INTO WEST STREET OR INTO GALE STREET, RIGHT INTO MOORE ROAD, LEFT INTO WARWICK AVENUE (ALONG WARWICK AVENUE, LEFI INTO CADONGATE ROAD AND PROCEED TO CANONGATE SOUTH TAXI RANK), OR (RIGHT INTO WEST STREET); LEFT INTO FILED STREET, LEFT INTO QUEEN STREET, RIGHT INTO VICTORIA STREET OTHE END POINT ON VICTORIA STREET OPPOSITE SOLDIERS WAY BUS RANK.

RESTRICTED FROM PICKING UP ALONG BEREA ROAD SOUTH AND WEST STREET

12.2 239GUT20018400047779 - PUTNEY PLACE (ENSIMBINI) TO DURBAN TAXI RANK

ENSIMBINI (PUTNEY PLACE) TO DURBAN (VICTORIA STREET TAXI STOP).

FROM THE STARTING POINT AT THE INTERSECTION OF NUBIAN AVENUE AND PUTNEY PLACE/STAFFORD CRESCENT, ALONG NUBIAN AVENUE, LEFT INTO BOROUGH ROAD, LEFT INTO DUNBAR ROAD, RIGHT INTO WIGGINS ROAD, LEFT INTO BELLAIR ROAD, RIGHT INTO JAN SMUTS HIGHWAY LEFT INTO BRICKFIELD ROAD, LEFT INTO AND LEFT INTO AN ON-RAMP TO THE WESTERN FREEWAY (N) EASTBOUND, ALONG THE N3, LEFT INTO AN OFF-RAMP TO BEREA ROAD NORTH, RIGHT INTO BOTANIC GARDENS ROAD, LEFT INTO BEREA ROAD SOUTH, INTO BEREA ROAD INTO WEST STREET, LEFT INTO FIELD STREET, LEFT INTO QUEENS STREET, RIGHT INTO VICTORIA STREET TO THE END POINT OF VICTORIA STREET OPPOSITE SOLDIER'S WAY BUS RANK.

ALTERNATIVE

FROM THE STARTING POINT AT THE INTERSECTION OF NUBIAN AVENUE AND PUTNEY PLACE/STAFFORD CRESCENT, ALONG NUBIAN AVENUE, RIGHT INTO BOROUGH ROAD, RIGHT INTO DUNBAR ROAD, LEFT INTO BOOTH ROAD, INTO FRANCOIS ROAD, LEFT INTO UMBILO ROAD (RIGHT INTO BEREA ROAD INTO WEST STREET OR INTO GALE STREET, RIGHT INTO MOORE ROAD, LEFT INTO WARWICK AVENUE (ALONG WARWICK AVENUE, LEFT INTO CANONGATE ROAD AND PROCEED TO CANONGATE SOUTH TAXI RANK) OR RIGHT INTO WEST STREET, LEFT INTO FIELD STREET, LEFT INTO QUEEN STREET, RIGHT INTO VICTORIA STREET TO THE END POINT ON VICTORIA STREET OPPOSITE SOLDIER'S WAY BUS RANK. INWARD JOURNEY - FROM ENSIMBINI (PUTNEY PLACE) TO DURBAN (CANONGATE SOUTH TAXI RANK)/FROM THE STARTING POINT AT THE INTERSECTION OF NUBIAN AVENUE AND PUTNEY PLACE/STAFFORD CRESCENT, ALONG NUBIAN AVENUE, LEFT INTO BOROUGH ROAD, LEFT INTO DUNBAR ROAD, RIGHT INTO WIGGINS ROAD, LEFT INTO AN ON-RAMP TO THE WESTERN FREEWAY(NS), EASTBOUND, ALONG THE NS, LEFT INTO AN OFF-RAMP TO BEREA ROAD NORTH, INTO OLD DUTCH ROAD, RIGHT INTO MARKET ROAD, RIGHT INTO LEOPOLD STREET, INTO CANONGATE ROAD SOUTH TAXI RANK.

RESTRICTED FROM PICKING UP ALONG BEREA ROAD SOUTH AND WEST STREET.

RETURN

FROM CANONGATE SOUTH TAXI RANK (DURBAN) TO: ENSIMBINI (PUTNEY PL.) INTO CANONGATE ROAD, INTO THE WESTERN FREEWAY, (S), WESTBOUND LEFT INTO AN OFF-RAMP TO BRICKFIELD ROAD, LEFT INTO BRICKFIELD ROAD, RIGHT INTO JAN SMUTS HIGHWAY, LEFT INTO BELLAIR ROAD, RIGHT INTO WIGGINS ROAD, LEFT INTO DUNBAR ROAD, RIGHT INTO BOROUGH ROAD, RIGHT INTO NUBIAN AVENUE AND PROCEED TO THE END POINT AT THE INTERSECTION OF NUBIAN AVENUE AND PUTNEY PLACE AND STAFFORD CRESCENT.

RETURN JOURNEY - FROM VICTORIA STREET TAXI STOP TO STARTING POINT: ENSIMB.



LGKZNG08-2022-MAY

REGION: ALL

12.3 21004R21004R00047783 - DURBAN METRO TO DURBAN METRO

INWARD JOURNEY

FROM RANK NO.70 (DUNBAR ROAD) CATO MANOR TO DURBAN (CANONGATE SOUTH TAXI RANK)

FROM RANK NO.70 ON DUNBAR ROAD, ALONG DUNBAR ROAD, RIGHT INTO WIGGINS ROAD, LEFT INTO BELLAIR ROAD, RIGHT INTO JAN SMUTS HIGHWAY, LEFT INTO BRICKFIELD ROAD, LEFT INTO RANDLES ROAD, LEFT INTO AN ON-RAMP TO THE WESTERN FREEWAY, (8), EASTBOUND, (N3), ALONG THE N3, LEFT INTO AN OFF-RAMP TO BEREA ROAD NORTH, ALONG BEREA ROAD NORTH, INTO OLD DUTCH ROAD, RIGHT INTO MARKET ROAD, RIGHT INTO MARKET ROAD, RIGHT INTO LAONONGATE ROAD AND PROCEED TO THE END POINT AT CANONGATE SOUTH TAXI RANK.

DETLIBNI JOLIBNIEN

FROM CANONGATE ROAD SOUTH TAXI RANK (DURBAN) TO STARTING POINT: RANK NO70 (DURBAR ROAD) CATO MANOR.

INTO CANONGATE ROAD, INTO WESTERN FREEWAY (NB), WESTBOUND, LEFT INTO AN OFF-RAMP TO BRICKFIELD ROAD, LEFT INTO BRICKFIELD ROAD, RIGHT INTO JAN SMUTS HIGHWAY, LEFT INTO BELLAIR ROAD, RIGHT INTO WIGGINS ROAD, LEFT INTO DUNBAR ROAD, ALONG DUNBAR ROAD AND PROCEED TO RANK NO:70 ON DUNBAR ROAD.

RETURN JOURNEY

FROM VICTORIA STREET TAXI STOP TO STARTING POINT: RANK NO70 (DUNBAR ROAD) CATO MANOR.

FROM PICK UP POINT ON VICTORIA STREET, RIGHT INTO QUEEN STREET, RIGHT INTO RUSSEL STREET, LEFT INTO LEOPOLD STREET, INTO CANONGATE ROAD, INTO THE WESTERN FREEWAY (NB) WESTBOUND, LEFT INTO AN OFF-RAMP TO BRICKFIELD ROAD, LEFT INTO BRICKFIELD ROAD, RIGHT INTO JAN SMUTS HIGHWAY, LEFT INTO BELLAIR ROAD, RIGHT INTO WIGGINS ROAD, LEFT INTO DUNBAR ROAD, ALONG DUNBAR ROAD AND IPROCEED TO RANK NO:70 ON DUNBAR ROAD.

12.4 21004R21004R00047785 - CATO MANOR (DUNBAR ROAD) TO DURBAN (CANNON GATE SOUTH)
FROM RANK NO. 70 DUNBAR ROAD, ALONG DUNBAR ROAD, CROSS OVER BOOTH ROAD, INTO RIDGE VIEW ROAD, LEFT INTO SUNDERLAND ROAD,
LEFT INTO UMKUBAAN DRIVE, RETURN ALONG UMKUBAAN DRIVE, RIGHT INTO RIDGE VIEW ROAD, RIGHT INTO BOOTH ROAD, LEFT INTO BELLAIR
ROAD, AND PROCEED ALONG BELLAIR ROAD TO THE RANK ON BELLAIR ROAD, AND PROCEED ALONG BELLAIR ROAD, RIGHT INTO JAN SMUTS
HIGHWAY, LEFT INTO BRICKFIELD ROAD, LEFT INTO RANDLES ROAD, LEFT INTO AN ON-RAMP TO THE WESTERN FREEWAY (13), EASTBOUND, ALONG
THE N3, LEFT INTO AN OFF-RAMP TO BEREA ROAD NORTH INTO OLD DUTCH ROAD, RIGHT INTO MARKET STREET, RIGHT INTO LEOPOLD STREET,
INTO CANONGATE SOUTH TAXI RANK.

ALTERNATIVE

RIGHT INTO BOTANIC GARDENS ROAD, LEFT INTO BEREA ROAD SOUTH, INTO BEREA ROAD, INTO WEST STREET, LEFT INTO FIELD STREET, LEFT INTO QUEEN STREET, RIGHT INTO VICTORIA STREET TO THE END POINT ON VICTORIA STREET OPPOSITE SOLDIERS WAY BUS RANK AND RETURN AS PER

RETURN

FROM VICTORIA STREET TAXI STOP TO STARTING POINT: RANK NO70 (DUNBAR ROAD) CATO MANORS.
FROM PICK UP POINT ON VICTORIA STREET, RIGHT INTO QUEEN STREET, RIGHT INTO RUSSEL STREET, LEFT INTO LEOPOLD STREET, INTO
CANONGATE ROAD INTO THE WESTERN FREEWAY (NB), WESTBOUND, LEFT INTO AN OFF-RAMP TO BRICKFIELD ROAD, LEFT INTO BRICKFIELD, RIGHT
INTO JAN SMUTS HIGHWAY, LEFT INTO BELLAIR ROAD, RIGHT INTO WIGGINS ROAD, LEFT INTO DUNBAR ROAD, ALONG DUNBAR ROAD AND PROCEED
TO RANK NO: 70 DUNBAR.

INTO GALE STREET, RIGHT INTO MOORE ROAD, LEFT INTO WARWICK AVENUE, [ALONG WARWICK AVENUE, LEFT INTO CANONGATE ROAD AND PROCEED TO CANONGATE SOUTH TAXI RANK] AND RETURN AS PER4.2

FROM CANONGATE SOUTH TAXI RANK, INTO CANONGATE ROAD, INTO WESTERN FREEWAY N, WESTBOUND, LEFT INTO CANONGATE ROAD, INTO AN OFF-RAMP TO BRICKFIELD ROAD, RIGHT INTO JAN SMUTS HIGHWAY, LEFT INTO BELLAIR ROAD PROCEED LEFT INTO BOOTH ROAD, LEFT INTO RIDGE VIEW ROAD, LEFT INTO SUNDERLAND ROAD, LEFT INTO UMKUBAAN DRIVE, RETURN ALONG UMKUBAAN DRIVE, RIGHT INTO RIDGE VIEW ROAD, ACROSS BOOTH ROAD INTO DUNBAR ROAD AND PROCEED TO RANK NO. 70 ON DUNBAR ROAD.



LGKZNG08-2022-MAY

REGION: ALL

Application Number: APP0139151

Applicant: MS NSELE 3) ID NO. 7211285455081 Association: NOT AVAILABLE

Existing Licence Holder: NOT APPLICABLE 5)

6)

2)

4)

ID NO. NOT APPLICABLE

Existing Licence Holder Address: NOT APPLICABLE

Applicant Address:

EMPANGENI

Type of application: NEW OPERATING LICENCE

Vehicle Type: OTHER

11)

Region: KING CETSHWAYO

8) Operating Licence Number: NOTAVAILABLE

Gazette Number: LGKZNG08-2022-MAY

10) 1 X 0 (SEATED)

12.1

KZPRERC2868129 - SCHOLARS AND THEIR PERSONAL EFFECTS:
NSELE HOME, WARD 22 NSIMBINI RESERVE TO STEPPING STONES PRE-PRIMARY SCHOOL.
THE VEHICLE STARTS AT NSELE HOME, NSIMBINI RESERVE AREA WITH2 CHILDREN, TURN RIGHT TO JOIN MDLEBE MPUMA ROAD THEN PROCEED STRAIGHT, TURN LEFT ONTO IMPALA STREET, CONTINUE STRAIGHT TO HOUSE NUMBERS IMPALA STREET AND PICK UP1 CHILD PROCEED STRAIGHT WITH THE SAME ROAD, TURN LEFT ONTO UNNAMED STREET, CONTINUE STRAIGHT TO HOUSE NO.1586 UMGAKLA STREET, PROCEED STRAIGHT TO HOUSE NO.1586 UMGAKLA STREET AND PICK UP1 CHILD MAKE A U-TURN AND PROCEED BACK ON THE SAME ROUTE THEN TURN LEFT ONTO MDLEBE MPUMA ROAD, PROCEED STRAIGHT, PASS NEMBULA'S PLACE, TURN LEFT ONTO NSEZI STREET, THEN TURN RIGHT ONTO MTSHIVOVO STREET, CONTINUE STRAIGHT THEN TURN LEFT, PROCEED TO HOUSE NO.1622 SAGWACA STREET AND PICK UP2 CHILDREN, MAKE A U-TURN, PROCEED BACK STILL ON SAGWACA STREET TURN RIGHT ON MTSHIVOVO STREET, THEN TURN LEFT ONTO NSEZI STREET, TURN LEFT AGAIN ONTO MDLEBE MPUMA ROAD, PROCEED STRAIGHT, AT THE ROBOT INTERSECTION AFTER PASSING THE UMFOLOZI TVET COLLEGE TURN LEFT ONTO INTOKOZO STREET, PROCEED STRAIGHT AND TURN RIGHT ONTO UMKANI STREET AND PICK UP1 CHILD AT HOUSE NO.2592 UMKANI STREET THEN MAKE A U-TURN, LEFT ONTO INTOKOZO STREET AND PICK UP STREET AND PICK UP STRAIGHT AND TURN RIGHT ONTO UMKANI STREET AND PICK UP1 CHILD AT HOUSE NO.2592 UMKANI STREET THEN MAKE A U-TURN, LEFT ONTO INTOKOZO STREET AND PICK UP STRAIGHT AND TURN RIGHT ONTO UMCOUNT ON UMZWILLI STREET PROCEED STRAIGHT, TURN LEFT ONTO INTOKOZO STREET AND PICK UP 1 CHILD AND STREET AND STRAIGHT TO HOUSE NO.3151 HLUNGUNHUNGU STREET AND PICK UP 1 CHILD MAKE A U-TURN AND THEN TURN RIGHT ONTO HOKOZON STREET AND PICK UP 1 CHILD MAKE A U-TURN AND THEN TURN RIGHT ONTO HOKOZON STREET AND PICK UP 1 CHILD MAKE A U-TURN AND THEN TURN RIGHT ONTO HOKOZON STREET AND PICK UP 1 CHILD MAKE A U-TURN AND THEN TURN RIGHT ONTO HOKOZON STREET AND PICK UP 1 CHILD MAKE A U-TURN AND THEN TURN RIGHT ONTO HOKOZON STREET AND PICK UP 1 CHILD MAKE A U-TURN AND THEN TURN CHILDREN AT STEPPING STONES PRE-PRIMARY

THEN PARK THE VEHICLE NEXT TO SCHOOL AND WAIT FOR SCHOOL DEPARTURE AND USE THE SAME ROUTE TO DROP OFF ALL LEARNERS AT THEIR HOMES



LGKZNG08-2022-MAY

REGION: ALL

1) Application Number: APP0139599

Applicant: NE QWABE ID NO. 6806120410083

3)

Association: MASIBAMBISANE TAXI OWNERS ASSOCIATION

5) Existing Licence Holder: DB QWABE

ID NO. 5607115735083

2) Gazette Number: LGKZNG08-2022-MAY

4) Applicant Address: PO BOX 244 MKUZE 3965

6) Existing Licence Holder Address:

PO BOX 244 MKUZE KWAZULU-NATAL 3965

8) Operating Licence Number: LGKZN0603000243

10) 1 X 15 (SEATED) + 0 (STANDING)

7) Type of application: DECEASED TRANSFER

9) Vehicle Type: MINIBUS 11) Region: UMKHANYAKUDE

11) Region: UMKHANYAKUDE

12.1 KZPRERC2762240 - JOZINI TO MBAZWANA

FROM JOZINI TAXI RANK TO MBAZWANA TURN RIGHT INTO P444, TURN RIGHT INTO P444 TO MBAZWANA AND RETURN, PICK AND DROP USING THE SAME ROUTE.

12.2 KZPRERC2762289 - JOZINI TO MSELENI

FROM JOZINI TAXI RANK TO MSELENI TURN RIGHT INTO P444 TO MSELENI D1885 PICK AND DROP AND RETURN, PICK AND DROP USING THE SAME ROLITE

12.3 KZPRERC2762338 - JOZINI TO KWAJOBE

FROM JOZINI TAXI RANK TO KWAJOBE TURN RIGHT INTO P444 TURN RIGHT INTO D820 TO KWAJOBE PICK AND DROP AND RETURN BACK AND DROP OFF USING THE SAME ROUTE.

12.4 KZPRERC2762387 - JOZINI TO GUJINI

FROM JOZINI TAXI RANK TO GUJINI TURN RIGHT INTO A1138 GUJINI PICK AND DROP AND RETURN USING THE SAME ROUTE.

12.5 KZPRERC2762436 - JOZINI TO MHLEKAZI

FROM JOZINI TAXI RANK TO MHLEKAZI MKUZE P-2-8 TURN LEFT INTO D1887 TO MHLEKAZI AND RETURN ON THE SAME ROUTE PICK AND DROP.

12.6 KZPRERC2762485 - JOZINI TO VELAKUKHANYA

FROM JOZINI TAXI RANK TO VELAKUKHANYA MKUZE № TURN LEFT INTO D464 TURN LEFT INTO D464 TURN RIGHT INTO P2-8 TURN LEFT INTO A1160 TURN RIGHT INTO A1153 TO VELAKUKHANYA AND RETURN PICK AND DROP ON THE SAME ROUTE.

12.7 KZPRERC2762534 - JOZINI TO TSHANENI

FROM JOZINI TAXI RANK TO TSHANENI P2-8 TURN RIGHT INTO P236 TURN LEFT INTO D1823 TO MAVELA PICK AND DROP AND RETURN USING THE SAME ROLLTE

12.8 KZPRERC2762583 - JOZINI TO MAVELA

FROM JOZINI TAXI RANK TO MAVELA STORE P2-8 TURN RIGHT INTO P236 TURN LEFT INTO K1823 TO MAVELA PICK AND DROP AND RETURN PICK AND DROP ON THE SAME ROUTE.

12.9 KZPRERC2762632 - JOZINI TO PONGOLA

FROM JOZINI TAXI RANK TO PONGOLA TURN LEFT FROM TAXI RANK STRAIGHT AND TURN RIGHT INTO 102 TO PONGOLA TOWN PICK AND DROP AND RETURN USING THE SAME ROUTE.

12.10 KZPRERC2762681 - JOZINI TO KWASIKHEMELELE

FROM JOZINI TAXI RANK TO KWASIKHEMELELE JOZINI № TURN RIGHT P522 TURN RIGHT INTO P449 LEFT D9 TURN D1834 AND GO STRAIGHT TO KWASIKHEMELELE PICK AND DROP AND RETURN USING THE SAME ROUTE.

12.11 KZPRERC2762730 - JOZINI TO EKUHLEHLENI

FROM JOZINI TAXI RANK TO EKUHLEHLENI JOZINI N2 TURN RIGHT P522 BHAMBANANA TURN LEFT P443 TO D1841 TURN LEFT TO D1911 EKUHLEHLENI CLINIC PICK AND DROP AND RETURN USING THE SAME ROUTE.

12.12 KZPRERC2762779 - JOZINI TO MANYISENI

FROM JOZINI TAXI RANK TO MANYISENI CLINIC JOZINI № TURN RIGHT AT BHAMBANANA TURN LEFT INTO R443 TO D1841 TO MANYISENI CLINIC PICK AND DROP AND RETURN USING THE SAME ROUTE.

12.13 KZPRERC2762828 - JOZINI TO INGWAVUMA

FROM JOZINI TAXI RANK TO INGWAVUMA JOZINI № TURN RIGHT INTO P522 BHAMBANANA TURN LEFT INTO P443 TO INGWAVUMA PICK AND DROP AND RETURN USING THE SAME ROUTE.

JOZINI TO INGWAVUMA (ALTERNATIVE)

FROM JOZINI TAXI RANK TURN RIGHT INTO P522 TURN RIGHT INTO P522 TURN LEFT INTO D850 TURN LEFT INTO D1837 TO INGWAVUMA PICK AND DROP AND RETURN USING THE SAME ROUTE.

12.14 KZPRERC2762877 - JOZINI TO NDUMO

FROM JOZINI TAXI RANK TURN RIGHT INTO P522 BHAMBANANA TURN RIGHT INTO P443 TURN LEFT INTO P435 UP TO NDUMO PICK AND DROP AND RETURN WITH PASSENGERS ON THE SAME ROUTE.

12.15 KZPRERC2762926 - JOZINI TO HLUHLUWE

FROM JOZINI TAXI RANK TURN LEFT SRAIGHT WITH JOZINI ROAD AND ON № TURN LEFT STRAIGHT TO HLUHLUWE TAXI RANK AND RETURN WITH PASSENGERS USING THE SAME ROUTE.



LGKZNG08-2022-MAY REGION: ALL

12.16	KZPRERC2762975 - JOZINI TO MTUBATUBA	
	FROM JOZINI TO MTUBATUBA TAXI RANK USING EAGLE TURN LEFT ON № TURN LEFT INTO R102 TO MTUBATUBA AND RETURN WITH PASSENGER USING THE SAME ROUTE.	
12.17	KZPRERC2763024 - JOZINI TO EMPANGENI	
	FROM JOZINI TAXI RANK TURN LEFT INTO P522 TURN LEFT INTO N2 STRAIGHT PASS HLUHLUWE, MTUBATUBA STRAIGHT THEN TURN RIGHT INTO P475 STRAIGHT AND TURN LEFT INTO MAIN ROAD THEN TURN RIGHT INTO TANNER ROAD UP TO B-RANK TAXI RANK AND RETURN WITH PASSENGERS USING THE SAME ROUTE.	
12.18	KZPRERC2763073 - JOZINI TO MKHUZE	
	FROM JOZINI TAXI RANK LEFT INTO N2 TAKE LEFT INTO KINGFISH LEFT INTO KLEBE UP TO MKHUZE TAXI RANK AND RETURN WITH PASSENGERS USING THE SAME ROUTE.	
12.19	KZPRERC2763122 - JOZINI TO KWANGWANASE	
	FROM JOZINI TAXI RANK TURN RIGHT INTO P522 IN T-JUCTION TURN RIGHT INTO P443 STRAIGHT TO KWANGWANASE TAXI RANK AND RETURN WITH PASSENGERS USING THE SAME ROUTE.	
12.20	KZPRERC2763171 - JOZINI TO CALTONVILLE	
	FROM JOZINI TAXI RANK TURN LEFT INTO P522, TURN RIGHT INTO N2 STRAIGHT PASS PONGOLA STRAIGHT PASS PIET RITIEF PASS ERMELO JOIN N7 TURN RIGHT INTO N3 STRAIGHT, TURN LEFT INTO R29 STRAIGHT PASS KLERSDORP THEN TURN RIGHT INTO R23 UP TO CARLTONVILLE AND RETURN WITH PASSENGERS USING THE SAME ROUTE.	
12.21	PRERC2763220 - JOZINI TO JOHANNESBURG	
	FROM JOZINI TAXI RANK TURN LEFT INTO P522 TURN RIGHT INTO N2 STRAIGHT INTO PONGOLA, PIET RETIEF TURN RIGHT TO R23, TURN LEFT TO MURRAY STREET R29 TO BETHAL, TRICHARD, KINROSE DEVON SPRINGS, TURN RIGHT R51, PAUL KRUGER HOOFWEG, TURN LEFT TO VOORTREKKER TO BENONI RANK, TURN LEFT TO R21 TO BOKSBURG TURN RIGHT TO R29, OR ERMELO JOIN N17 STRAIGHT THEN TURN RIGHT INTO N3 STRAIGHT, TURN RIGHT INTO M2, TURN LEFT INTO RISSIK AND THEN TURN RIGHT DEVILLIERS TO PARK CITY AND RETURN OR TURN TO JOE SLOVO TURN LEFT TO WOLMARANE TURN LEFT HARRISSON TURN LEFT DEVILLIERS TO PARK CITY AND RETURN WITH PASSENGERS.	
	JOZINI TO JOHANNESBURG (ALTERNATIVE)	
	FROM JOZINI TAXI RANK TURN LEFT INTO P522 TURN RIGHT INTO N2 STRAIGHT INTO PONGOLA, PIET RETIEF TURN RIGHT TO R23, TURN LEFT R21 THEN TURN RIGHT R11, TURN LEFT TO MURRAY STREET R29 TO BETHAL, TRICHARD, KINROSE ALENDRA AND SPRINGS N7 TURN RIGHT KYFDELAAN R29, TURN RIGHT RS1 PAUL KRUGER HOOFWEG TURN LEFT TO BENONI R29 TURN LEFT TO VOORTREKKER STRAIGHT TO BENONI TAXI RANK TURN TO PIANTATION STREET M2, TURN LEFT TO RISSIK TURN RIGHT DEVILLIES TO PARK CITY IN JOHANNESBURG OR TURN LEFT JOE SLOVO, TURN LEFT TO WOLMARNE AND TURN LEFT HARRISSION TO DE VILLIES TO PARK CITY IN JOHANNESBURG AND RETURN WITH PASSENGERS USING THE SAME ROUTES.	
12.22	KZPRERC2763269 - JOZINI TO ULUNDI	
	FROM JOZINI TAXI RANK TURN LEFT INTO P522 TURN LEFT INTO N2 THEN TURN RIGHT INTO R618, TURN RIGHT INTO R66 STRAIGHT AND TURN RIGHT AGAIN IN PRINCESS MAGOGO UP TO ULUNDI TAXI RANK DROP OFF AND RETURN WITH PASSENGERS USING THE SAME ROUTE.	
12.23	KZPRERC2763318 - JOZINI TO NONGOMA	
	FROM JOZINI TAXI RANK TURN LEFT INTO P522, TURN LEFT ON N2 THEN TURN RIGHT INTO R618, TURN RIGHT INTO R66 UP TO NONGOMA TAXI RANK DROP OFF AND RETURN WITH PASSENGERS USING THE SAME ROUTE.	
12.24	KZPRERC2763416 - JOZINI TO GOLELA	
	FROM JOZINI TAXI RANK TURN LEFT INTO P522, TURN RIGHT INTO N2 AND TURN RIGHT INTO NO NAME ROAD GRAVELL ROAD UP TO GOLELA AND RETURN USING THE SAME ROUTE.	
12.25	KZPRERC2763465 - JOZINI TO STANGER	
	FROM JOZINI TAXI RANK TURN LEFT INTO P522, TURN RIGHT INTO N2 STRAIGHT THEN TURN LEFT INTO NO NAME ROAD AND TURN LEFT INTO STANGER UP TO STANGER TAXI RANK AND RETURN WITH PASSENGERS USING THE SAME ROUTE.	
12.26	KZPRERC2763514 - JOZINI TO MABIBI	
	FROM JOZINI TAXI RANK TURN RIGHT INTO P532, TURN RIGHT INTO P449 AND TURN LEFT INTO D9, TURN RIGHT INTO 1850 UP TO MABIBI AND RETURN USING THE SAME ROUTE.	
12.27	KZPRERC2763563 - JOZINI TO EBUHLENI	
	FROM JOZINI TAXI RANK TURN LEFT INTO P522 TURN LEFT INTO N2 THEN TURN LEFT INTO R618, TURN LEFT INTO D180, TURN RIGHT INTO D240, TURN RIGHT D1812 PICK AND DROP UP TO EBUHLENI AND RETURN USING THE SAME ROUTE.	
12.28	KZPRERC2763808 - JOZINI TO MKHONJENI	
	FROM JOZINI TAXI RANK TURN RIGHT INTO P522, TURN RIGHT INTO P449 THEN TURN LEFT INTO D9 STRAIGHT UP TO MKHONJANENI PICK AND DROP AND RETURN BACK WITH PASSENGERS.	
12.29	KZPRERC2763759 - JOZINI TO MANABA	
	FROM JOZINI TAXI RANK TURN RIGHT INTO P522 TURN RIGHT INTO P449 THEN TURN LEFT INTO D9, TURN RIGHT INTO D1850 TURN RIGHT IN UP TO MANABA PICK AND DROP AND RETURN USING THE SAME ROUTE AND RETURN WITH PASSENGERS.	
12.30	KZPRERC2763710 - JOZINI TO BIVA KLEBE	
	FROM JOZINI TAXI RANK TURN RIGHT INTO P522, TURN RIGHT INTO P449 THEN TURN LEFT INTO D9, TURN RIGHT INTO D21 AND GO STRAIGHT UP TO BIZA PICK AND DROP AND RETURN USING THE SAME ROUTE.	
12.31	KZPRERC2763661 - JOZINI TO MANGQUNGUBEZANA	
	FROM JOZINI TAXI RANK TURN LEFT INTO P522, TURN LEFT INTO N2 THEN TURN LEFT INTO KING FISH, TURN RIGHT INTO P2/8 AND THEN TURN LEFT INTO D1887 UP TO MANGQUNGUBEZANA PICK AND DROP AND RETURN USING THE SAME ROUTE WITH PASSENGERS.	
12.32	KZPRERC2763612 - JOZINI TO MASHAVANE	
	FROM JOZINI TAXI RANK TURN RIGHT INTO P522 GO STRAIGHT UP TO T-JUNCTION THEN TURN LEFT INTO P443, TURN RIGHT INTO P1842 UP TO MASHAVANA PICK AND DROP AND RETURN WITH PASSENGERS USING THE SAME ROUTE.	



LGKZNG08-2022-MAY REGION: ALL

12.33	KZPRERC2763857 - JOZINI TO GERMISTON
	FROM JOZINI TAXI RANK TURN LEFT INTO P522 TURN RIGHT INTO N2 PASS PONGOLA, PIET RETIEF, ERMELO JOIN N17 TURN RIGHT INTO R29 PASS BETHAL TRICHARD, KINROSS, LEANDRA JOIN R51 PAUL KRUGER HOUFWEG, TURN LEFT INTO R21 VOORTREKKER PASS BENONI TURN LEFT INTO R21 UP TO GERMISTONE TAXI RANK AND RETURN USING THE SAME ROUTE WITH PASSENGERS.
12.34	KZPRERC2763906 - JOZINI TO NQUTSHINI
	FROM JOZINI TAXI RANK TURN LEFT INTO P522, TURN RIGHT INTO N2 TURN LEFT INTO ZULUNYANA THEN LEFT INTO P22, TURN RIGHT INTO D675 UP TO NQUTSHINI PICK AND DROP AND RETURN USING THE SAME ROUTE.
12.35	KZPRERC2763955 - JOZINI TO VRYHEID
	FROM JOZINI TAXI RANK TURN LEFT INTO P522, TURN RIGHT INTO N2, TURN LEFT INTO R69, TURN LEFT INTO R66 THEN TURN RIGHT AT TOTAL GARAGE UP TO VRYHEID TAXI RANK DROP OFF AND RETURN BACK WITH PASSENGERS USING THE SAME ROUTE.
12.36	KZPRERC2764053 - JOZINI TO KLERKDORP
	FROM JOZINI TAXI RANK TURN LEFT INTO P522, TURN RIGHT INTO N2 STRAIGHT TO PONGOLA, PIET RETIEF, ERMELO TURN RIGHT TO R23, TURN LEFT TO R21, TURN RIGHT TO R11, TURN LEFT TO MURRAY STREET, R29 TO BETHAL TURN LEFT TO R29 TRIOCHARD, KINROSE ALEXANDRA TURN LEFT TO R50, TURN RIGHT TO N17, TURN LEFT N3 TURN LEFT TO N12, TURN LEFT TO UNDERSON DROP OFF AND RETURN WITH PASSENGERS USING THE SAME ROUTE.
12.37	KZPRERC2764004 - JOZINI TO DURBAN
	FROM JOZINI TAXI RANK TURN LEFT INTO P522, TURN LEFT INTO N2 PASS MKHUZE, HLUHLUWE, MTUBATUBA, RICHARDS BAY TURN RIGHT TO EMPANGENI, MTHUNZINI, GINGINDLOVU, STANGER, UMHLALI, SHAKASKRAAL, TONGAAT, VERULAM, MOUNT EDGECOMBE, AVOCA TO DURBAN AND RETURN WITH PASSENGERS USING THE SAME ROUTE.
12.38	KZPRERC2764102 - JOZINI TO WELKOM
	FROM JOZINI TAXI RANK TURN LEFT INTO P522 TURN RIGHT INTO N2 STRAIGHT INTO PONGOLA, PIET RETIEF TURN RIGHT TO R23, TURN LEFT R21 THEN TURN RIGHT R11, TURN LEFT TO MURRAY STREET R29 TO BETHAL, TRICHARD, KINROSS, ALENDRA, DEVON, SPRING N17 TURN LEFT TO N3 THEN TURN LEFT TO N12 CALTONVILLE, POTCHEFSTROOM TO WELKOM TAXI RANK DROP OFF AND RETURN WITH PASSENGERS USING THE SAME ROUTE.
12.39	KZPRERC2764151 - JOZINI TO NDONSA
	FROM JOZINI TAXI RANK TURN RIGHT INTO P522 TURN RIGHT TO P449 PICK AND DROP AND RETURN USING THE SAME ROUTE PICK AND DROP.
12.40	KZPRERC2764249 - JOZINI TO EKUKHANYENI
	FROM JOZINI TAXI RANK TURN RIGHT INTO P522, TURN LEFT INTO P443 STRAIGHT UP TO BHAMBANANA TURN RIGHT TO D1842 PICK AND DROP AND RETURN ON THE SAME ROUTE.
12.41	KZPRERC2764298 - JOZINI TO EMANYISENI
	FROM JOZINI TAXI RANK TURN RIGHT INTO P522 TURN LEFT INTO P443 TO D1841 MANYISENI CLINIC AND RETURN WITH THE SAME ROUTE PICK AND DROP.
12.42	KZPRERC2764347 - JOZINI TO BHAMBANANI
	FROM JOZINI TAXI RANK TURN RIGHT INTO P522 STRAIGHT TURN LEFT INTO P443 BHAMBANANI THEN RIGHT INTO D2375 UP TO BHAMBANANI PICK AND DROP AND RETURN WITH PASSENGERS USING THE SAME ROUTE.
12.43	KZPRERC2764396 - JOZINI TO JOZINI MALL
	FROM JOZINI TAXI RANK TURN RIGHT INTO P522 THEN TURN RIGHT ON THE T-JUNCTION STRAIGHT UP TO JOZINI MALL TAXI RANK PICK AND DROP AND RETURN USING THE SAME ROUTE.
12.44	KZPRERC2764445 - JOZINI TO MBOZA
	FROM JOZINI TAXI RANK TURN RIGHT INTO P522 TURN RIGHT INTO JOZINI MALL ROAD PASS MALL, TURN LEFT INTO P1834 STRAIGHT PASS MJINDI FARM GO STRAIGHT UP TO MBOZA PICK AND DROP AND RETURN USING THE SAME ROUTE.
12.45	KZPRERC2764494 - JOZINI TO MSIYANE
	FROM JOZINI TAXI RANK TURN RIGHT INTO P522 STRAIGHT THEN TURN LEFT INTO D850 UP TO MSIYANE PICK AND DROP AND RETURN WITH PASSENGERS USING THE SAME ROUTE.
12.46	KZPRERC2764200 - JOZINI TO MABUYAKHULU
	FROM JOZINI TAXI RANK TURN RIGHT INTO P522 TURN LEFT TO P443 TO MABUYAKHULU PICK AND DROP AND RETURN ON THE SAME ROUTE.
12.47	KZPRERC2763367 - JOZINI TO HLABISA
	FROM JOZINI TAXI RANK TURN LEFT INTO P522, TURN LEFT INTO N2 THEN TURN RIGHT INTO P450 UP TO HLABISA TAXI RANK DROP OFF AND RETURN WITH PASSENGERS USING THE SAME ROUTE.



LGKZNG08-2022-MAY

REGION: ALL

Application Number: APP0139695 1)

Applicant: SM MAPHUMULO 3) ID NO. 8604015333082

Association: UMZUMBE TAXI OWNERS ASSOCIATION

Existing Licence Holder: SE MLAMBO 5)

ID NO. 7406285903086

Gazette Number: LGKZNG08-2022-MAY 2)

Applicant Address: 4) P O BOX F296 UMLAZI 4001

Existing Licence Holder Address: P.O BOX 31982 6)

UMZUMBE KWAZULU-NATAL

Type of application: NORMAL TRANSFER 7)

Vehicle Type: MINIBUS 9)

11)

Operating Licence Number: LGKZN1003001221 8)

10) 1 X 15 (SEATED) + 0 (STANDING)

Region: UGU-OGWINI

22063U22063V00165427 - UMZUMBE TO HIBBERDENE 12.1

EXIT 2 TO HIBBERDENE

FROM UMZUMBE TAXI RANK TO ALL VILLAGES WITHIN UMZUMBE, NAMES OF THE VILLAGES: KWAHLONGWA FAIRVIEW,
MORRISION,MSWILILI,PEAK,STORE,ODEKE,MAGOG,QWABE,MAHLAHLANE,KWAMDAKA,TRIBIAL COURT,COMMUNITY HALL,KWAMADLALA, PICK AND
DROP PASSENGERS AND EXIST TO DIFFERENT DESTINATION.PROCEED WITH DI50 PASSING FAIRVIEW MISSION, TURN LEFT JOINING M4 TO DURBAN PROCEED STRAIGHT INTO BROOK STREET RANK NO 90. OFFLOAD AND LOAD PASSENGERS AND RETURN TO UMZUMBE RANK IN REVERSE OERDER

22063U220B5600165434 - UMZUMBE TO MAGISTRATE COURT

EXIT 3 TO MAGISTRATE COURT

EARLY TO MINISTRATE COUNTY
FROM UNZUMBE TAXI RANK TO ALL VILLAGES WITHIN UMZUMBE, NAMES OF THE VILLAGES: KWAHLONGWA FAIRVIEW, MORRISION,
MSWILILI,PEAK,STORE,ODEKE,MAGOG,QWABE,MAHLAHLANE,KWAAMDAKA,TRIBIAL COURT,COMMUNITY HALL,KWAMADLALA, PICK AND DROP
PASSENGERS AND EXIST TO DIFFERENT DESTINATION,PROCEED WITH DISO,PASSING FAIRIEW MISSION TURN LEFT JOINING R102,ISIPHOFU ROAD TURN LEFT OR RIGHT INTO MAGISTRATE COURT DROP, PICK AND RETURN IN REVERSE TO UMZUMBE

12.3 22063U22066V10165435 - UMZUMBE TO UMZINTO

EXIT 4 TO UMZINTO

EXIT 4 TO UMZINTO
FROM UMZUMBE TAXI RANK TO ALL VILLAGES WITHIN UMZUMBE, NAMES OF THE VILLAGES: KWAHLONGWA FAIRVIEW, MORRISION,
MSWILILI,PEAK,STORE,ODEKE,MAGOG,QWABE,MAHLAHLANE,KWAAMDAKA,TRIBIAL COURT,COMMUNITY HALL,KWAMADLALA, PICK AND DROP
PASSENGERS AND EXIST TO DIFFERENT DESTINATION.PROCEED WITHIN DISO PASSING FAIRVIEW MISSION TURN LEFT JOINING RI02 PROCEED
STRAIGHT WITH R102 TURN RIGHT JOINING FREEWAY PA NORTH,TURN LEFT UMZINTO NORTH R612,TURN LEFT INTO R612. UMZINTO NORTH PROCEED
WITH R612, RIGHT INTO UMZINTO PASS SET OF ROBOTS TURN RIGHT INTO MAIN ROAD, RIGHT INTO UMZINTO TAXI RANK DROP OFF LOAD RETURN TO THE UMZUMBE ON THE SAME ROUTE.

12.4 22063U22067A00165443 - UMZUMBE TO PORT SHEPSTONE

EXIT 5 TO PORT SHEPSTONE.

FROM UNZUMBE TAXI RANK TO ALL VILLAGES WITHIN UMZUMBE, NAMES OF THE VILLAGES: KWAHLONGWA FAIRVIEW, MORRISION, MSWILILI,PEAK,STORE,ODEKE,MAGOG,QWABE,MAHLAHLANE,KWAAMDAKA,TRIBIAL COURT,COMMUNITY HALL,KWAMADLALA, PICK AND DROP PASSENGERS AND EXIST TO DIFFERENT DESTINATION.PROCEED WITH DI50 PASSING FAIRVIEW MISSION TURN RIGHT JOINING R102 PROCEED STRAIGHT.ROBOT TURN RIGHT IMMEDIATE LEFT.RIGHT STRAIGHT TO THE TAXI RANK OFF LOAD AND BACK TO UMZUMBE

12.5 22063U220B5700165444 - UMZUMBE TO WEMA

EXIT 6 TO WEMA

FROM UMZUMBE TAXI RANK TO ALL VILLAGES WITHIN UMZUMBE, NAMES OF THE VILLAGES: KWAHLONGWA FAIRVIEW, MORRISION,
MSWILLIL,PEAK,STORE,ODEKE,MAGOG,QWABE,MAHLAHLANE,KWAAMDAKA,TRIBIAL COURT,COMMUNITY HALL,KWAMADLALA, PICK AND DROP
PASSENGERS AND EXIST TO DIFFERENT DESTINATION.PROCEED WITH DI50 PASSING FAIRVIEW MISSION TURN LEFT JOINING R102 PROCEED WITH R102,TURN RIGHT JOINING FREEWAY Nº NORTH, PROCEED STRAIGHT TURN AT ISIPINGO LEFT TO JOYNER ROAD AND AT INTERSECTION TURN LEFT INTO WEMA TAXI RANK OFFLOAD AND LOAD BACK TO UMZUMBE.

12.6 22063U22067A00165445 - UMZUMBE TO PORT SHEPSTONE

EXIT 7 TO PORT SHEPSTONE
FROM UMZUMBE TAXI RANK TO ALL VILLAGES WITHIN UMZUMBE, NAMES OF THE VILLAGES: KWAHLONGWA FAIRVIEW, MORRISION,
MSWILILI,PEAK,STORE,ODEKE,MAGOG,QWABE,MAHLAHLANE,KWAAMDAKA,TRIBIAL COURT,COMMUNITY HALL,KWAMADLALA, PICK AND DROP
PASSENGERS AND EXIST TO DIFFERENT DESTINATION.QWABE PROCEED WITH DI95 PASS ASSISI CLINIC STRAIGHT TO OSHABENI AND TAKE RIGHT
TURN TO BATSTONES DRIFT CROSS UMZIMKHULU BRIDGE TURN LEFT TO SUGSRMILL ROAD AND JOIN NELSON MANDELA DRIVE AND PROCEED TO PORT SHEPSTONE TAXI RANK

22063U2206LS10165446 - UMZUMBE TO DURBAN AND WEMA 12.7

ALTERNATIVE EXIT.

FROM UMZUMBE JOINING FREEWAY TO DURBAN AND WEMAFROM UMZUMBE TAXI RANK TO ALL VILLAGES WITHIN UMZUMBE. NAMES OF THE VILLAGES: KWAHLONGWA FAIRVIEW, MORRISION, MSWILILI, PEAK, STORE, ODEKE, MAGOG, QWABE, MAHLAHLANE, KWAAMDAKA, TRIBIAL
COURT, COMMUNITY HALL, KWAMADLALA, PICK AND DROP PASSENGERS AND EXIST TO DIFFERENT DESTINATION. PROCEED WITH D95, RIGHT
LOISIANA ROAD PROCEED WITH LOISIANA INTERSECTION TURN LEFT, IMMEDIATE LEFT INTO FREEWAY IN NORTH PASS TOLLGATE CALLED UMTENTWENI JOIN FREEWAY N2 AND PROCEED TO NORMAL DESCRIPTION TO DURBAN AND WEMA.

12.8 22063U22067A00165459 - UMZUMBE OWABE TO PORT SHEPSTONE

FROM UMZUMBE,QWABE TO PORT SHEPSTONEFROM UMZUMBE TAXI RANK TO ALL VILLAGES WITHIN UMZUMBE, NAMES OF THE VILLAGES KWAHLONGWA FAIRVIEW, MORRISION, MSWILILI,PEAK,STORE,ODEKE,MAGOG,QWABE,MAHLAHLANE,KWAAMDAKA,TRIBIAL COURT,COMMUNITY HALL,KWAMADLALA, PICK AND DROP PASSENGERS AND EXIST TO DIFFERENT DESTINATION, PROCEED WITH DISS RIGHT TO LOISIANA ROAD PROCEED LOUISIANA INTERSECTION CROSS ST FAITS ROAD TO BATSTONES DRIFT ROAD UMZIMKHULU BRIDGE LEFT TO SUGARMILL ROAD AND JOIN NELSON MANDELA DRIVE AND PROCEED TO PORT SHEPSTONE.



LGKZNG08-2022-MAY **REGION: ALL**

12.9

22063U2206LS10165425 - UMZUMBE TO DURBAN

EXIT 1 TO DURBAN:
FROM UMZUMBE TAXI RANK TO ALL VILLAGES WITHIN UMZUMBE, NAMES OF THE VILLAGES: KWAHLONGWA FAIRVIEW, MORRISION,
MSWILILI,PEAK,STORE,ODEKE,MAGOG,QWABE,MAHLAHLANE,KWAAMDAKA,TRIBIAL COURT,COMMUNITY HALL,KWAMADLALA, PICK AND DROP
PASSENGERS AND EXIST TO DIFFERENT DESTINATION,PROCEED TO DISO PASSING FAIRVIEW MISSION,TURN LEFT JOINING R102 PROCEED WITH
R102 TURN RIGHT JOINING FREEWAY Nº NORTH,TURN LEFT EXIT 51 JOINING M4 TO DURBAN PROCEED STRAIGHT INTO BROOK STREET RANK NO 9
OFF LOAD AND LOAD PASSENGERS AND RETURN TO UMZUMBE RANK REVERSE ORDER.



LGKZNG08-2022-MAY

REGION: ALL

	Province of KwaZulu-Natal		REGION: ALL
1)	Application Number: APP0139753	2)	Gazette Number: LGKZNG08-2022-MAY
3)	Applicant: C B MATENJWA ID NO. 6302175405087 Association: HLUHLUWE L.AND L.DIST. TAXI OWNERS ASS.	4)	Applicant Address: PO BOX 333 HLUHLUWE KWAZULU-NATAL
5)	Existing Licence Holder: NOT APPLICABLE ID NO. NOT APPLICABLE	6)	3960 Existing Licence Holder Address: NOT APPLICABLE
7)	Type of application: NEW OPERATING LICENCE	8)	Operating Licence Number: NOTAVAILABLE
9) 11)	Vehicle Type: MINIBUS Region: UMKHANYAKUDE	10)	1 X 15 (SEATED) + 0 (STANDING)
12.1	2207TM1205GJ10051958 - HLUHLUWE TO JOHHANESBURG FROM HLUHLUWE TOWN, TURN RIGHT ONTO R22 ROAD, TURN RIGHT ON ROAD, PASS EMELO, BETHAL, KINROSS, LEANDRA, TURN LEFT ONTO R2: PLAZA, PROCEED AND PASS GERMISTON, TURN LEFT ONTO N	9 ROAD, TU URN LEFT (IRN RIGHT ONTO N17 ROAD, PASS SPRINGS, BRAKPAN TOLL DNTO N17 ROAD PASS CLEVELAND, TURN LEFT ONTO RISSIK
12.2	2207TM1205GJ10146453 - HLUHLUWE TO GAUTENG		•
	FROM HLUHLUWE TOWN, TURN RIGHT ONTO R22 ROAD, TURN RIGHT ON ROAD, PASS EMELO, BETHAL, KINROSS, LEANDRA, TURN LEFT ONTO R29 PLAZA, PROCEED AND PASS GERMISTON, TURN LEFT ONTO NB ROAD, TU STREET, TURN RIGHT ONTO DEVILLIERS STREET, LEFT ONTO WANDERE	9 ROAD, TU URN LEFT (IRN RIGHT ONTO N17 ROAD, PASS SPRINGS, BRAKPAN TOLL DNTO N17 ROAD PASS CLEVELAND, TURN LEFT ONTO RISSIK
12.3	2207TM21007X10146456 - HLUHLUWE TAXI RANK TO HLABISA. FROM HLUHLUWE TAXI RANK TURN RIGHT TO PROCEED TO R22 ROAD P. AND TURN RIGHT ONTO P475 ROAD PASS ZIEUNDENI SCHOOL NGOODIN LEFT ONTO P475 PASS NHLWATHI CLINIC, PROCEED AND PASS SOKESIN HLABISA HOSPITAL TO HLABISA TAXI RANK AND RETURN THE SAME ROL	II AREA, EZ MBONE STO	IBAYENI TRIBAL, PASS KWESAMATHONGA, KWATEBA AND TURN
12.4	2207TM2206LS10051956 - HLUHLUWE TO DURBAN FROM HLUHLUWE TOWN, USING THE SAME ROUTE AS ABOVE ON № RO, TURN LEFT ONTO R66 ROAD, GINGINDLOVU PROCEED TO DOKODWENI, ONTO 258 ROAD MADADENI, PROCEED TO N2 ROAD, TURN RIGHT ONTO PASS ESHAKA VILLAGE, PROCEED ONTO № ROAD BALLITO, PROCEED O	TURN RIGH R74 ROAD,	IT ONTO N2 ROAD, TURN LEFT TO TUGELA PLAZA AND RIGHT TURN RIGHT ONTO D233 ROAD, PROCEED ONTO R102 ROAD,
12.5	2207TM2206LS10146451 - HLUHLUWE TO DURBAN		
	FROM HLUHLUWE TOWN, USING THE SAME ROUTE AS ABOVE ON № RO/ TURN LEFT ONTO R66 ROAD, GINGINDLOVU PROCEED TO DOKODWENI, ONTO 258 ROAD MADADENI, PROCEED TO № ROAD, TURN RIGHT ONTO PASS ESHAKA VILLAGE, PROCEED ONTO M4 ROAD BALLITO, PROCEED C UMHLANGA ROCKS, RIGHT TO M17 ROAD BEREA CENTRE AND BACK	TURN RIGH R74 ROAD,	IT ONTO N2 ROAD, TURN LEFT TO TUGELA PLAZA AND RIGHT TURN RIGHT ONTO D233 ROAD, PROCEED ONTO R102 ROAD,
12.6	2207TM22074410051954 - HLUHLUWE TO MTUBATUBA		
	FROM HLUHLUWE TOWN, TURN RIGHT INTO R22 ROAD, PASS MKONGE F CHARTERS CREEK, SHIKISHELA AREA, TURN LEFT ONTO R618 ROAD TO		
12.7	2207TM22074410146449 - HLUHLUWE TO MTUBATUBA.	05/1105	# 10 m m m m m m m m m m m m m m m m m m
	FROM HLUHLUWE TOWN, TURN RIGHT INTO R22 ROAD, PASS MKONGE F CHARTERS CREEK, SHIKISHELA AREA, TURN LEFT ONTO R618 ROAD TO		
12.8	2207TM22076I10146457 - HLUHLUWE TAXI RANK TO NONGOMA TAXI RANI	K.	
	FROM HLUHLUWE TURN RIGHT TO R22 ROAD PASS MKONGE FARM AND ZIFUNDENI NGODINI AREA ZIBAYENI TRIBAL, MTHWADLANA STORE, EVU ROAD PASS MVULAZI AREA, BHEKUMTHETHWA, IMONA RIVER TO NONGO	KANE ARE	A CROSS IWELA RIVER AND PROCEED TURN RIGHT ONTO R18
12.9	2207TM22077Z10146452 - HLUHLUWE TO MKUZE		
	FROM HLUHLUWE TOWN, TURN ONTO R22 ROAD, TURN LEFT ONTO N2 R TO MKHUZE TAXI RANK AND BACK	ROAD, PASS	S NGWENI, MHLOSINGA, BAYALA, TURN RIGHT ONTO ROAD
12.10	2207TM22077Z10146461 - HLUHLUWE TO MBAZWANA		
	FROM HLUHLUWE TAXI RANK TURN LEFT ONTO R22 ROAD PASS HLUHLU KWAKAAS, MDUKU, AND MNQOBOKAZI PASS LOWER MKUZE RIVER PRO SAME ROUTE.		
12.11	2207TM2207TM00051957 - HLUHLUWE TO MKUZE FROM HLUHLUWE TOWN, TURN ONTO R22 ROAD, TURN LEFT ONTO N2 R TAXI RANK AND BACK.	ROAD, PASS	S NGWENI, MHLOSINGA, BAYALA, TURN RIGHT ONTO TO MKHUZE
12.12	2207TM2207TM00051960 - CHARTER SERVICE		
40.15	FROM HLUHLUWE TAXI RANK TO POINT WITHIN THE PROVINCE OF KZN (ONLY. NO F	PICKING UP OR SETTING DOWN OF PASSENGERS EN ROUTE.
12.13	2207TM2207TM00146454 - NHLWATHI TO HLUHLUWE TAXI RANK. FROM NHLWATHI CLINIC P451 ROAD PASS TEBHA, MATSHAMHLOPHE, KV AND PASS ZIFUNDENI MACABUZELA AND TURN LEFT AT NGANWINI ONTO	O R22 ROAD	PASS SIMOLO AREA TREE LODGE UMZINENE RIVER AND CROSS
12.14	N2 ROAD PROCEED AND PASS MKONGE FARM TO HLUHLUWE TAXI RAN 2207TM2207TM00146462 - MNQOBOKAZI TO HLUHLUWE TAXI RANK	IK AND RET	URN.

FROM MNQOBOKAZI INTO R22 ROAD PASS KWAGIBA SCHOOL, EMADOLWENI KWAMDUKU AREA, MAKHASA TRIBAL, PROCEED AND PASS ISIBHIAYI RIVER, KWAKAAS FARM, FALSE BAY TO HLUHLUWE TOWN AND RETURN TO THE SAME ROUTE.



LGKZNG08-2022-MAY

Province of KwaZulu-Natal REGION: ALL

2207TM2207TM00146463 - NOMPONDO TO HLUHLUWE TAXI RANK. 12.15 FROM NOMPONDO STORE ONTO D856 PASS NCEMANE TURN ONTO R22 ROAD PROCEED AND PASS MAZINYWENI, KWABHEJANE, MGANWINI, KWASIMOLO AND CROSS UM ZINENE RIVER PASS TREE LODGE AND CROSS Nº ROAD MKONGE FARM TO HLUHLUWE AND RETURN TO THE SAME ROUTE 12 16 2207TM2207XJ10051955 - HLUHLUWE TO EMPANGENI FROM HLUHLUWE TURN RIGHT ONTO R22 ROAD PASS MKONGE FARM, TURN LEFT ONTO № ROAD PROCEED TO MTUBA, KWAMSANE, MFOLOZI, MBONAMBI AREA, TURN RIGHT ONTO D249 NSELENI ROAD, PROCEED ONTO D342 ROAD, RICHARDSBAY, TURN RIGHT ONTO № ROAD, PASS NSEZI RIVER, TURN RIGHT ONTO ROAD, PASS HID BACK. 12.17 2207TM2207XJ10146450 - HLUHLUWE TO EMPANGENI FROM HLUHLUWE TURN RIGHT ONTO R22 ROAD PASS MKONGE FARM, TURN LEFT ONTO Nº ROAD PROCEED TO MTUBA, KWAMSANE, MFOLOZI, MBONAMBI AREA, TURN RIGHT ONTO D249 NSELENI ROAD, PROCEED ONTO D342 ROAD, RICHARDSBAY, TURN RIGHT ONTO № ROAD, PASS NSEZI RIVER, TURN RIGHT ONTO R102 ROAD, PASS EMPANGENI RAIL AND BACK. 12.18 KZNNRCBC601NS114874 - HLUHLUWE TO MAKHOWE FROM HLUHLUWE TAXI RANK TURN RIGHT INTO R22 ROAD PASS MKHONGO FARM CROSS N2 PASS THREE LODGE, PASS MZINENE RIVER, TURN RIGHT INTO P470 PAS ECHIBINI CHURCH, PASS HLUHLUWE PRIMARY SCHOOL PICK AND DROP, TURN RIGHT INTO 1991 GO STRAIGHT PASS ZINTAMBENE SCHOOL, THE ROAD IS LIKE A CIRCLE UNTIL YOU JOINT P470 AGAIN TURN LEFT INTO MAKHOWE PICK AND DROP AND RETURN USING THE SAME ROUTE TO HLUHLUWE TAXI RANK. 12.19 KZNNRCBC601NS114905 - HLUHLUWE TO NIBELA FROM HLUHLUWE TAXI RANK TURN LEFT INTO MAIN ROAD AND TURN LEFT INTO R2 TURN LEFT ON THE CIRCLE PASS BUILD IT SHOP THEN TURN RIGHT AND PROCEED WITH R22, PASS RAILWAY LINE, PASS UMZINENE RIVER GO STRAIGHT PICK AND DROP PASS KASI FARM, PASS BHICAYI RIVER, TURN RIGHT INTO D675 PASS MDUKU CLINIC STRAIGHT PICK AND DROP AND RETURN USING THE SAME ROUTE. 12.20 KZNNRCBC601NS114936 - HLUHLUWE TO GABADELA FROM HLUHLUWE TAXI RANK TURN LEFT INTO MAIN ROAD AND TURN RIGHT INTO R2 PASS MKONGE FARM CROSS N2 ROAD, TREE LODGE AND TURN RIGHT ON TOP 47O ROAD PICK UP AND DROP PASSENGERS PASS ECHIBINI CHURCH PROCEED PASS UMZINENE RIVER, HLUHLUWE PRIMARY SCHOOL, PASS EMAKHOWE CLINIC EMAKHOWE STORE, PICK AND DROP PROCEED TO GABADELA PRIMARY SCHOOL AND RETURN TO THE SAME ROUTE TO HLUHLUWE TAXI RANK. 12.21 KZNNRCBC601NS114967 - HLUHLUWE TO KWAMTHOLE FROM HLUHLUWE TAXI RANK PICK UP PASSENGERS TURN RIGHT INTO F22 PASS MKONGE FARM, CROSS IMROAD PASS TREE LODGE, TURN LEFT INTO PASS MACABUZELA RIVER, EZIFUNDENI SCHOOL PICK AND DROP PASSENGERS, PROCEED TO NGODINI, EZIBAYENI TRIBAL TURN LEFT INTO P451 ROAD PICK AND DROP PASSENGERS PASS KWALANGA STORE, PASS OPHINDISWENI AREA, MANSIYA SCHOOL TO EMPANZAKAZI AREA PICK ANI DROP PASSENGERS AND RETURN THE SAME ROUTE. 12.22 KZNNRCBC601NS114998 - HLUHLUWE TO EMPANZAKAZI FROM HLUHLUWE TAXI RANK PICK UP PASSENGERS TURN RIGHT INTO R22 ROAD PASS MKONGE FARM, CROSS N2 ROAD, PASS TREE LODGE, TURN RIGHT INTO P745 ROAD PASS MACABUXELA RIVER, EZIFUNDENI SCHOOL, PICK UP AND DROP PASSENGERS, PROCEED TO NGODINI, EZIBAYENI TRIBAL TURN LEFT INTO P451 ROAD PICK UP AND DROP PASSENGERS PASS KWALANGA STORE, PASS OPHINDISWENI AREA, MANSIYA SCHOOL TO EMPANZAKAZI AREA PICK AND DROP PASSENGERS AND RETURN USING THE SAME ROUTE. 12.23 KZNNRCBC601NS115029 - HLUHLUWE TO KWAJOBE FROM HLUHLUWE TAXI RANK PICK UP PASSENGERS TURN LEFT INTO R22 ROAD PASS RAILWAY STATION TURN RIGHT ON TO R22 PASS FALSE BAY ROAD, KWAKAAS FARM ISIBHAYI RIVER, PASS MDUKU TRIBAL, MNQOBOKAZI TRIBAL, CROSS LOWER MKHUZE RIVER, TURN LEFT ON TO DŒO ROAD PICK AND DROP PASSENGERS PASS EZINESHE TRIBAL, CEZWANE AREA TO KWAJOBE AREA PICK UP AND DROP PASSENGERS AND RETURN WITH

THE SAME ROUTE TO HLUHLUWE TAXI RANK.

12.24 KZNNRCBC601NS115060 - HLUHLUWE TO NKUNDUSI

FROM HLUHLUWE TAXI RANK PICK UP PASSENGERS TURN LEFT INTO R22 ROAD AND TURN RIGHT ONTO P27 PASS BONAMANZI LODGE, PASS DUM AZULU LODGE CROSS HLUHLUWE RIVER PROCEED TO EQAKWINI SCHOOL ONTO D1922 ROAD PICK AND DROP PASSENGERS TO NKUNDUSI AND MAKE A U-TURN ON TO P495 ROAD, TURN LEFT ONTO N2 ROAD, TURN LEFT ONTO D1 23 ROAD PASS KWAMSHENGU FARM PICK AND DROP PASSENGERS AND TURN INTO P27 ROAD PASS UMZINENE RIVER USING THE SAME ROUTE TO HLUHLUWE TAXI RANK.



LGKZNG08-2022-MAY

REGION: ALL

1) Application Number: APP0140152

3) Applicant: SB NDLELA ID NO. 9012175515085

ID NO. 9012175515085 Association: UZIMELENI TAXI ASSOCIATION

5) Existing Licence Holder: JL ZUMA

ID NO. 6510105660080

2) Gazette Number: LGKZNG08-2022-MAY

4) Applicant Address: P O BOX 1087 HOWICK 3290

6) Existing Licence Holder Address:

PO BOX 21 NOTTINGHAM ROAD

3280

HOWICK

7) Type of application: NORMAL TRANSFER

9) Vehicle Type: MINIBUS

8) Operating Licence Number: LGKZN0403002199

10) 1 X 15 (SEATED) + 0 (STANDING)

11) Region: UMGUNGUNDLOVU

12.1 22068A22068A00051240 - HOWICK TO KARKLOOF

FROM BELL STREET TAXI RANK TURN LEFT INTO (R103) MAIN STREET TURN RIGHT INTO (P141) KARKLOOF ROAD AND THEN OPERATE AS PER FORWARD ROUTE BACK TO KARKLOOF.

RETURN ROUTE.

FROM KARKLOOF RESERVE WEST (GUY FARM) OPERATE ALONG (D185) TILL TURN LEFT INTO (P145) AND TURN RIGHT INTO (P141) KARKLOOF ROAD PROCEED TILL TURN LEFT INTO (R103) MAIN STREET AND TURN RIGHT INTO BELL TAXI RANK OPPOSITE HOWICK FALLS GARRAGE.

ALTERNATIVE ROUTE

FROM BELL STREET TAXI RANK TURN LEFT INTO (Ri03) MAIN STREET AND THEN OPERATE AS PER FORWARD ROUTE BACK TO KARKLOOF RESERVE WEST (GUY FARM).

RETURN ROUTE.

FROM KARKLOOF RESERVE WEST (GUY FARM) OPERATE ALONG (D315) TURN LEFT INTO (P165) CURRYS POST ROAD TURN LEFT INTO (R103) MAIN STREET AND THEN OPERATE AS PER ROUTE \emptyset) TO BELL STREET TAXI RANK.

12.2 22068A22068A00051242 - HOWICK TO DARGLE OLD POLICE STATION:

FROM SOMME STREET TAXI RANK PROCEED STRAIGHT CROSS BELL STREET AND TURN LEFT INTO (R103) MAIN STREET AND THEN OPERATE AS PER FORWARD ROUTE BACK TO DARGLE OLD POLICE STATION (KAMU).

RETURN ROUTE: FROM DARGLE OLD POLICE STATION OPERATE ALONG (P134) DARGLE ROAD AND THEN PASS THE FOLLOWING LOCATIONS: ENTRANCE TO (D666), FINCHLY NURSEY, SALGADES FARM, (D17), DARGLE SUPPLY STORE, LIONS RIVER POLO GROUND, HEBRON HAVEN TURN OFF AND THEN TURN RIGHT INTO (R103) PASS LIONS RIVER CATTLE SALE YARD, THOKANS STORE, LIONS RIVER CEMENTERY, MANDELA MANUMENT AND TURN LEFT INTO (R103) MAIN STREET PASS TWEEDIE STORE, PALLET LINK, LEMAC TIMBERS, SUNFIELD, ROMAN CATHOLIC CHURCH, MINI MARKET, TOYOTA HALFWAY AND THEN TURN RIGHT INTO SOMME STREET AND PROCEED TO SOMME TAXI RANK.

12.3 22068A22068A00051243 - HOWICK TO NOTTINGHAM ROAD.

FROM SOMME STREET TAXI RANK IN HOWICK PROCEED STRAIGHT CROSS HARVARD STREET, BELL STREET AND THEN TURN LEFT INTO (R03) MAIN STREET AND OPERATE AS PER FORWARD ROUTE TO NOTTINGHAM.

RETURN ROUTE.

FROM NOTTINGHAM ROAD TAXI RANK TRAVEL ALONG (RI03) PASS THE FOLLOWING LOCATIONS, RAWDOWNS HOTEL, ENTRANCE TO VILLAGE SCHOOL, D830, BALGOWAN TRAIN STATION, SWISS AND CHEESE, DI8, GRANNY MOUSE HOTEL, LIDGETTON SHOPS, ST IVES STUD ENTRANCE TO DIGGY WIGGLY FARM STALL, LIONS RIVER SALE CATTLE SALE YARD, THOKANS STORE LIONS RIVER CEMETERY, MANDELA MANUMENT AND THEN TURN LEFT INTO (R103) MAIN STREET PASS TWEEDIE STORE, PALLET LINK, LEMAC TIMBERS, SUNFIELD, ROMAN CATHOLIC CHURCH, MINI MARKET, HALFWAY TOYOTA AND TURN RIGHT INTO SOMME STREET LEADING TO SOMMESTREET TAXI RANK IN HOWICK.

12.4 22068A22068G00051239 - HOWICK TO MOUNT WEST

FROM BELL STREET TAXI RANK, TURN LEFT INTO (RI03) MAIN STREET AND THEN OPERATE AS PER FORWARD ROUTE BACK TO MOUNT WEST BP

RETURN ROUTE: FROM MOUNT WEST BP SERVICE STATION PROCEED ALONG (P165) AND THEN PASS THE FOLLOWING LOCATIONS: GREEN FARM, ARLINGTON SAWMILL, AND THEN PROCEED INTO (P165) CURRY POST ROAD PASS BALGOWAN TURN OFF CURRYS POST STORE, CURRY'S POST LODGE, MULBERRY HILL GUEST HOUSE, FAIR FIELD TURN OFF, OLD HALLIWEL HOTEL, GROUNDCOVER, 1269, 1287 AND THEN TURN LEFT INTO (R103) MAIN STREET PROCEED TILL TURN RIGHT INTO SOMME STREET AND TURN LEFT INTO BELL STREET LEADING TO BELL STREET TAXI RANK OPPOSITE HOWICK FAILS GARAGE

NB: NO RESTRICTION FROM PICKING UP AND SETTING DOWN ON FORWARD AND RETURN JOURNEY, BUT PASSENGERS TO BE PICKED UP DROPPED OFF ALONG THE ROUTE ONLY AT TAXI STOPS DESIGNATED BY THE MUNICIPALITY.



LGKZNG08-2022-MAY

REGION: ALL

| 12.5 | 22068A22068300051236 - HOWICK TO MPOPHOMENI

FROM APPROVED TAXI RANK IN HOWICK, SOMME STREET TURN RIGHT INTO HARVARD STREET, TURN RIGHT INTO R03 MAIN STREET AND THEN PASS THE FOLLOWING LOCATIONS SARMCOL, MIDLANDS HOSPITAL (ENKAMBINI), GREENFIELD, ESOKENI AND THEN PROCEED INTO ZEEDERBERG ROAD, TURN RIGHT AT TRAFFIC LIGHTS AT MERRIVALE SHELL SERVICE STATION, TURN RIGHT INTO 817 BOSTON ROAD AND THEN PASS SATAN STORES, TUMBLE ROAD, EMAKANINI, N.P.B. AND THEN TURN RIGHT INTO MANDELA HIGHWAY, TURN RIGHT INTO TAMBO ROAD, TURN LEFT INTO CHRIS HANI HIGHWAY THEN TURN LEFT INTO MHLONGO ROAD AT ST. ANNE TRANSITS TAXI RANK, TURN RIGHT INTO MANDELA HIGHWAY THEN PASS MPOPHOMENI TAXI RANK PROCEED ALONG THE SAME ROAD TILL PASS TRANSITS TAXI RANK AT ANGLICAN CHURCH THEN PROCEED TO EBUMNANDINI, MPOPHOMENI CEMENTARY AND WARD8 (EMASHINGENI).

FROM WARD 8 (EMASHINGENI), MPOPHOMENI CEMENTARY AND EBUMNANDINI OPERATE ALONG MANDELA HIGHWAY TILL PASS MPOPHOMENI TAXI RANK AND EMHLANGENI THEN TURN RIGHT INTO (R617) BOSTON ROAD AND THEN FOLLOW FORWARD ROUTE TILL CROSS UMNGENI BRIDGE AND THEN TURN LEFT INTO MORLING STREET, TURN RIGHT INTO SOMME STREET TAXI RANK THEN PROCEED STRAIGHT CROSS HARVARD STREET, BELL STREET AND THEN TURN LEFT INTO MAIN STREET PASS HALFWAY TOYOTA, MINI MARKET, ROMAN CATHOLIC CHURCH, SUMFIELD AND THEN TURN LEFT INTO GREENDALE SHOPPING CENTRE AND THEN RETURN ALONG MAIN STREET TILL TURN LEFT INTO GUSH AVE AT MINI MARKET, TURN RIGHT INTO MARE STREET, TURN RIGHT INTO KARKLOOF ROAD AND PROCEED LEFT INTO MAIN STREET AND TURN RIGHT INTO MORLING RIGHT RIGHT

12.6 22068322068T10051237 - MPOPHOMENI TO PIETERMARITZBURG

FROM MPOPHOMENI TAXI RANK PROCEED INTO MANDELA HIGHWAY, TURN RIGHT INTO (18817) BOSTON ROAD AND THEN PROCEED TILL TURN RIGHT TO JOIN (N3) FREEWAY (EAST BOUND) AND THEN OPERATE AS PER ROUTE (2) TO MASUKWANE TAXI RANK IN PIETERMARITZBURG.

FROM MASUKWANE TAXI RANK, TURN LEFT INTO (M70) CHURCH STREET, TURN LEFT TO JOIN (N8) FREEWAY (WEST BOUND) AND THEN PROCEED TILL HOWICK AND UNDERBERG OFF RAMP, AT THE STOP SIGN, TURN LEFT INTO (18617) BOSTON ROAD AND THEN OPERATE AS PER FORWARD ROUTE BACK TO MPOPHOMENI.

NB: RESTRICTED FROM PICKING UP ON FORWARD ROUTE BETWEEN CHATTERTON ROAD AND CHURCH STREET, BUT AT SELGRO CENTRE ALONG BOSHOFF STREET, ONLY PICK UP MPOPHOMENI AND INTENDED PASSENGERS ONLY AND CONVEY THEM TO MASUKWANE TAXI RANK FREE OF CHARGE, BUT PASSENGERS TO BE DROPPED OFF ALONG THE ROUTE, ONLY AT THE TAXI STOPS DESIGNATED BY THE MUNICIPALITY.

12.7 22068A22068T10051238 - HOWICK TO HILTON COLLEGE

FROM SOMME STREET TAXI RANK IN HOWICK TURN RIGHT INTO HARVARD STREET, TURN RIGHT INTO (R03) MAIN STREET AND THEN OPERATE AS ROUTE (2) TILL CEDARA INTERCHANGE AND TURN INTO (R103) OLD HOWICK ROAD AND TURN LEFT INTO (M80) HILTON AVENUE PASS HILTON CENTRE AND PROCEED TILL HILTON COLLEGE MAIN ENTRANCE.

FROM HILTON COLLEGE (MAIN ENTRANCE) PROCEED ALONG (M80) HILTON AVENUE TILL TURN RIGHT INTO (R103) OLD HOWICK ROAD AND TURN LEFT TO JOIN (N3) FREEWAY (WEST BOUND) AND THE PROCEED TILL HOWICK AND UNDERBERG OFF RAMP AT THE STOP SIGN TURN RIGHT INTO ZEERDERBERG ROAD AND THEN OPERATE AS PER FORWARD ROUTE TILL CROSS UMNGENI BRIDGE AND TURN LEFT INTO MORLING STREET, TURN RIGHT INTO SOMME STREET TAXI RANK AND THEN OPERATE AS PER RETURN ROUTE OF (L1) TO THE AFFECTED AREAS

12.8 22068A22068A00051961 - CONDITIONS/RESTRICTIONS

- 1. PASSENGERS MAY BE PICKED UP AND/OR SET DOWN ONLY AT DESIGNATED TAXI RANK OR TAXI STOP, WHICH SHALL EXCLUDE BUS STOPS.
- 2. ENTRY OR RANKING ON PRIVATE PROPERTY IS NOT PERMITTED WITHOUT PERMISSION OF THE LANDLORD, A COPY OF WHICH MUST BE SUPPLIED TO THE BOARD BEFORE ISSUE OPERATING LICENCE.

3.WITHOUT HAVING ENTERED INTO AN AGREEMENT WITH OTHER OPERATORS ON A COMMON ROUTE, AS CONTEMPLATED BY SECTIONS (2) (B) OF ACT 22 OF 2000, THE PICKING UP OR SETTING DOWN OF PASSENGERS ON SUCH ROUTE IS NOT PERMITTED. A COPY OF SUCH AGREEMENT MUST BE SUPPLIED TO THE BOARD.

- 4. AT RANKS, WHETHER ON -STREET OR OFF-STREET, ONLY THE TAXIS THAT CAN BE ACCOMMODATED IN THE DEMARCATED AREA MAY OCCUPY THE RANK, EXCESS VEHICLES MUST HOLD ELSEWHERE AT DESIGNATED HOLDING AREAS.
- 5. RANK PERMITS OR LETTERS OF AUTHORITY MUST BE PRODUCED IN RESPECT OF ALL RANKS IN MUNICIPAL ARREARS, IN PARTICULAR MAJOR TOWNS AND CITIES.
- 6. THE ALLOCATION OF ANY ROUTE OR PORTION OF A ROUTE IS SUBJECT. TO THE CONDITION THAT IT HAS BEEN APPROVED AND ALLOCATED IN GOOD FAITH AND THAT SUCH ROUTE WILL BE INVALID SHOULD IT. TRANSPIRE THAT THE ROUTE OR PORTION THEREOF WILL, OR HAS. CAUSED CONFLICT DUE TO IT HAVING BEEN APPROVED BASED ON. INCORRECT OR FALSE INFORMATION SUPPLIED TO THE BOARD OR AS A RESULT OF AN ERROR. IN SUCH INSTANCE THE OPERATING LICENCE. MUST BE RETURNED TO THE BOARD FOR CORRECTION.
- 7. THE VEHICLE MUST BE COVERED BY MOTOR VEHICLE INSURANCE AS WELL AS PERSONAL LIABILITY INSURANCE.

5)



GAZETTE

LGKZNG08-2022-MAY

REGION: ALL

Gazette Number: LGKZNG08-2022-MAY

Application Number: APP0140159

Applicant: MV SHOZI 3)

ID NO. 4402245259084 Association: ENGONYAMENI TAXI OWNERS ASSOCIATION

Applicant Address: 4)

L 419 UMLAZI UMLAZI

4031

2)

Existing Licence Holder Address: NOT APPLICABLE 6)

Type of application: NEW OPERATING LICENCE 7)

Existing Licence Holder: NOT APPLICABLE **ID NO.** NOT APPLICABLE

Vehicle Type: MINIBUS

Operating Licence Number: LGKZN1103000557 8)

1 X 15 (SEATED) + 0 (STANDING) 10)

Region: NINGIZMU 1 11)

21004R2209WC00049709 - ENGONYAMENI TO ISIPINGO
FROM AN APPROVED RANK ON ROAD P725, INTO AND ALONG D1031, LEFT INTO D1017, LEFT INTO D1011, INTO INWABE ROAD (PICK UP AND DROP
ALONG THE WAY), LEFT INTO P725 INTO MANGOSUTHU HIGHWAY, RIGHT INTO PRINCE MCAIZENI DRIVE, RIGHT INTO OLD MAIN ROAD, RIGHT INTO
ALEXANDER AVENUE, INTO ALEXANDER AVENUE TAXI RANK, ISIPINGO AND RETURN INTO AND ALONG ALEXANDER AVENUE, INTO THOMAS AVENUE
RIGHT INTO CHURCH LANE, LEFT INTO OLD MAIN ROAD AND PROCEED TO ENGONYAMENI ALONG THE REMAINDER OF THE FORWARD ROUTE IN



LGKZNG08-2022-MAY

REGION: ALL

1)	Application Number: APP0140160	2)	Gazette Number: LGKZNG08-2022-MAY
3)	Applicant: QMZ MAJOZI ID NO. 9109065244089 Association: M.N.R (UMLAZI WEST) TAXI ASSOCIATION	4)	Applicant Address: M 120 SUKUMA ROAD UMLAZI KWA-ZULU NATAL 4037
5)	Existing Licence Holder: NOT APPLICABLE ID NO. NOT APPLICABLE	6)	Existing Licence Holder Address: NOT APPLICABLE
7)	Type of application: NEW OPERATING LICENCE	8)	Operating Licence Number: LKNKZN0148188
9)	Vehicle Type: MINIBUS TAXI	10)	1 X 9-16 (SEATED) + 0 (STANDING)
11)	Region: NINGIZMU 2		
12.1	2202IR2202IR00049122 - M.N.R. UMLAZI WEST TAXI ASSOCIATION.		
	DURBAN METRO-DURBAN METRO.		
	FROM THE CORNER OF NGEWELE ROAD AND UKHOZI ROAD (UMLAZI S ROAD, RIGHT INTO UKHOZI ROAD, LEFT INTO MANGOSUTHU HIGHWAY		
12.2	2202IR2202IR00049123 - 2. FROM CORNER NGQWELE ROAD AND UKHOZ HIGHWAY, AND PROCEED TO CORNER OF ROAD 1202 AND MANGOSUT		
12.3	2202IR2202IR00049124 - FROM THE CORNER OF NGQWELE ROAD AND UMANGOSUTHU HIGHWAY, LEFT INTO JOSIAH DLAMINI ROAD, INTO ROAI PROCEED TO EZINDONGENI.		
12.4	2202IR2202IR00049125 - FROM THE CORNER OF NGQWELE ROAD AND UMANGOSUTHU HIGHWAY, LEFT INTO JOSIAH DLAMINI ROAD, RIGHT INT ROAD, LEFT INTO SCOALABA AVENUE, RIGHT INTO MPEVU ROAD, RIGHHIGHWAY AND PROCEED EZINDONGENI.	O MPEVU R	OAD, LEFT INTOROAD NO.108075 AND RETURN, LEFT INTO MPEVU
12.5	2202IR2202IR00049126 - FROM THE CORNER OF NGQWELE ROAD AND UNO.1103, LEFT INTO ROAD NO.1204 AND PROCEED TO EZINDONGENI.	JKHOZI ROA	D (UMLAZI STATION), ALONG NGQWELE ROAD, INTO ROAD
12.6	2202IR2202IR00049127 - FROM THE CORNER OF NGQWELE ROAD AND UMANGOSUTHU HIGHWAY, RIGHT INTO ROAD NO.1403, INTO ROAD NO.1		
12.7	2202IR2202IR00049128 - FROM CORNER OF NGQWELE ROAD AND UKHC MANGOSUTHU HIGHWAY, RIGHT INTO ROAD NO.1204, LEFT INTO ROAD MANGOSUTHU HIGHWAY AND PROCEED TO EZINDONGENI.		
12.8	2202IR2202IR00049129 - FROM THE CORNER OF NGQWELE ROAD AND UNO.1103, RIGHT INTO MABHUDU ROAD, LEFT INTO MQANGALA ROAD, RINTO MQANGALA ROAD, ROAD	IGHT INTO N ONG MAPH	MAPHUTHA ROAD, AND RETURN ALONG MAPHITHA ROAD, LEFT UTHA ROAD, LEFT INTO MQANGALA ROAD, RIGHT INTO MABHUDA
12.9	2202IR2202IR00049130 - FROM CORNER OF NGQWELE ROAD AND UKHO MNAGOSUTHU HIGHWAY, LEFT INTO ROAD NO. 403, RIGHT INTO VENI Y MANGOSUTHU HIGHWAY.		
12.10	2202IR2202IR00049131 - FROM ALL THE ROUTES (1-) ABOVE INTO MANG (A) EMAWELENI LEFT INTO ROAD NO. 2003 AND PROCEED TO EMALWENI AND RETURN		
	(B) UMSHIYENI HOSPITAL LEFT INTO ROAD LEADING TO EMSHIYENI HOSPITAL DROPPING OFF AN THE ROUTES.	ND PICKING	UP PASSENGERS AND RETURN TO UMLAZI STATION ALONG ANY OI
	(C) EZIMBUZINI TAXI RANK: RIGHT INTO VENI YENI ROAD, INTO ROAD NO 12, INTO OLD SOUTH COA ALONG OLD SOUTH COAST ROAD, INTO ROAD NO 12 AND PROCEED TO		

RETURN: FROM EZIMBUZINI TAXI RANK, INTO ROAD NO 12 INTO VENI YENI, MANGOSUTHU HIGHWAY AND PROCEED ALONG ANY ROUTES (I-9) ABOVE.



LGKZNG08-2022-MAY

REGION: ALL

2202IR21004R00049133 - UMLAZI TO DURBAN. 12.11

(I)PINE STREET NORTH TAXI RANK INTO THE M4. RIGHT INTO WEST STREET. FIELD STREET, PINE STREET

(I)PINE STREET NORTH TAXT RAINK INTO THE MR, RIGHT INTO WEST STREET, FIELD STREET, PINE STREET, SOLDIERS WAY, PINE STREET, RUSSELL (I)UNIVERSITY AVENUE TAXT RAINK INTO MR, LEFT INTO MOORE ROAD, WATERFRONT, RETURN ALONG POINT ROAD, INTO SHEPSTONE STREET, RUSSELL STREET, LEOPOLD ROAD, MARKET ROAD, SERVICE ROAD, UNIVERSITY AVENUE TAXT RAINK.
(III)POINT ROAD INTO WEST STREET, RIGHT INTO POINT ROAD, WATERFRONT, RETURN ALONG POINT ROAD, INTO SHEPSTONE STREET, BAY TERRACE, STANGER STREET, PINE STREET TO UNIVERSITY AVENUE OR PINE STREET.
(IV) DALTON TAXI RAINK: MR (SOUTHERN FREEWAY), LEFT EDWIN SWALES OFF-RAMP, RIGHT INTO SOUTH COAST ROAD, INTO EDWIN SWALES VC DRIVE, INTO UMBILO ROAD, GALE STREET, MOORE ROAD, RIGHT INTO SYDNEY ROAD) WILLIAMS ROAD TO DALTON TAXI RAINK, ALTERNATIVELY SOUTH COAST ROAD, WISELY ROAD, MAYDON ROAD, LEFT INTO MOORE ROAD, INTO WILLIAMS ROAD/SYDNEY ROAD, INTO DALTON ROAD TAXI RANK

(V)CLARWOOD VIA MONTCLAIR - MANGOSUTHU HIGHWAY, LEFT OLD SOUTH COAST ROAD, LEFT INTO PENDLEBURY ROAD, RIGHT INTO LEICESTER ROAD, LEFT INTO KENYON HOWDEN ROAD, RIGHT INTO MONTCLAIR ROAD, RIGHT INTO WOOD ROAD, INTO ROLAND CHAPMAN DRIVE, RIGHT INTO BLAMEY ROAD, RIGHT INTO SOUTH COAST ROAD, MANGOSUTHU HIGHWAY...UMLAZI.

(B) CLAIRWOOD - MANGOSUTHU HIGHWAY, OLD SOUTH COAST ROAD, SOUTH COAST ROAD, RIGHT INTO SIRDAR ROAD, AND RETURN ALONG SOUTH

COAST ROAD, RIGHT INTO MANGOSUTHU HIGHWAY...UMLAZI.

RESTRICTION: NO PICKING UP OF PASSENGERS WITHIN THE MONTCLAIR AREA FROM ENTERING PENDLEBURY ROAD UNTIL REACHING SOUTH COAST ROAD. (VI) JACOBS:

(A). MANGOSUTHU HIGHWAY. M4 (SOUTHERN FREEWAY). HIMALAYAS ROAD OFF-RAMP. RIGHT INTO

DURANTA ROAD, LEFT INTO LANSDOWNE ROAD, RIGHT INTO LERWICK ROAD, LEFT INTO CHAMBERLAIN
ROAD, LEFT INTO BLUFF ROAD, LEFT INTO SOUTH COAST ROAD OR RETURN ALONG SOME ROUTE TO UMLAZI.
(B). JACOBS VIA WERNA- MANGOSUTHU HIGHWAY, SOUTH COAST ROAD, RIGHT INTO HIMALAYAS ROAD, CONTINUE ALONG HIMALAYAS ROAD AND CONTINUE AS PER ROUTE (A) ABOVE.

(VII) BLUFF:
MANGOSUTHU HIGHWAY, M4 (SOUTHERN FREEWAY), HIMALAYAS OFF-RAMP INTO SERVICES ROAD, RIGHT INTO DURANTA ROAD, LEFT INTO TARA
ROAD, INTO GRAYS INN ROAD, AND PROCEED RIGHT INTO TARA ROAD, INTO RICHARSON ROAD, INTO WESELY ROAD LEFT INTO LIGHTHOUSE ROAD,
LEFT INTO BLUFF ROAD (M16), AND PROCEED TO SOUTH COAST ROAD LEFT INTO SOUTH COAST ROAD, RIGHT INTO MANGOSUTHU HIGHWAY AND
PROCEED TO STARTING POINT AS PER THE FORWARD ROUTE IN REVERSE.

CONDITIONS: NO PICKING UP OF PASSENGERS ALONG THE ROUTE OTHER THAN THOSE D.

2202IR2206RK00049134 - UMI AZI TO PINETOWN 12.12

11.1- VIA NEW GERMANY

MANGOSUTHU HIGHWAY, Nº FREEWAY, Nº (WESTERN FREEWAY), M13, LEFT INTO EDEN ROAD, OFF-RAMP RIGHT INTO STAPLETON ROAD, LEFT INTO OLD MAIN ROAD, RIGHT INTO ESKIM ROAD, LEFT INTO SHEPSTONE ROAD, RIGHT INTO CROMPTON STREET, RIGHT INTO HILL STREET AND PROCEED TO TAXI RANK.

MANGOSUTHU HIGHWAY, № FREEWAY, № WESTERN FREEWAY, M13 LEFT INTO EDEN ROAD, OFF-RAMP RIGHT INTO STAPLETON ROAD, LEFT INTO OLD MAIN ROAD, LEFT INTO CROMPTON STREET, RIGHT INTO HILL STREET AND PROCEED TO TAXI RANK.

MANGOSLITHU HIGHWAY IN FREEWAY IN WESTERN FREEWAY RIGHT INTO RICHMOND ROAD I FET INTO WESTMEAD ROAD RIGHT INTO AI BERT ROAD, LEFT INTO ALEXANDER ROAD, LEFT INTO TRAFFORD ROAD, RIGHT INTO GILLITS ROAD, LEFT INTO RICHMOND ROAD, INTO OLD MAIN ROAD, RIGHT INTO CROMPTON STREET, RIGHT INTO HILL STREET AND PROCEED TO THE TAXI RANK.

12.13 2202.JH2202IR00049480 - DALTON TAXI RANK

FROM M4 (SOUTHERN FREEWAY), LEFT EDWIN SWALES OFF-RAMP, RIGHT INTO SOUTH COAST ROAD, INTO EDWIN SWALES VC DRIVE, INTO UMBILO ROAD, GALE STREET, MOORE ROAD, RIGHT INTO SYDNEY ROAD / WILLIAMS ROAD TO DALTON TAXI RANK.

ALTERNATIVELY SOUTH COAST ROAD, WESLEY ROAD, MAYDON ROAD, LEFT INTO MOORE ROAD, INTO WILLIAMS ROAD / SYDNEY ROAD, INTO DALTON TAXI RANK

(V) CLAIRWOOD:

(A) CLAIRWOOD VIA MONTCLAIR - MANGOSUTHU HIGHWAY, LEFT OLD SOUTH COAST, LEFT INTO PENDLEBURY ROAD, RIGHT INTO LEISCESTER ROAL LEFT INTOP KENYON HOWDEN ROAD, RIGHT INTO MONTCLAIR ROAD, RIGHT INTO WOOD ROAD, INTO ROLAND CHAPMAN DRIVE, RIGHT INTO BLAMEY ROAD, RIGHT INTO SOUTH COAST ROAD, MANGOSUTHU HIGHWAY UMLAZI

(A) CEARMYOUNG MANGOSUTHU HIGHWAY, OLD SOUTH COAST ROAD, SOUTH COAST ROAD, RIGHT INTO SIRDAR ROAD, AND RETURN ALONG SOUTH COAST ROAD, RIGHT INTO MANGOSUTHU HIGHWAY UMLAZI.

RESTRICTION: NO PICKING UP OF PASSENGERS WITHIN THE MONTCLAIR ARE FROM ENTERING PENDLEBURY ROAD UNTIL REACHING SOUTH COAST ROAD.

(VII) BLUFF

FROM MANGOSUTHU HIGHWAY, M4 (SOUTHERN FREEWAY), HIMALAYAS OFF- RAMP INTO SERVICES ROAD RIGHT INTO DURANTA ROAD LEFT INTO TARA ROAD INTO GRAYS INN ROAD AND PROCEED RIGHT INTO TARA ROAD, INTO RICHARDSON ROAD INTO WESELEY ROAD LEFT INTO LIGHTHOUSE ROAD LEFT INTO BLUFF ROAD (M16) AND PROCEED TO SOUTH COAST ROAD LEFT INTO SOUTH COAST ROAD RIGHT INTO MANGOSUTHU HIGHWAY AND PROCEED TO STARTING POINT AS PER THE FORWARD ROUTE IN REVERSE

CONDITIONS: NO PICKING UP OF PASSENGERS ALONG THE ROUTE OTHER THAT THOSE DESTINATED FOR UMLAZI



LGKZNG08-2022-MAY **REGION: ALL**

2202IR2206LS00049481 - FROM ALL THE ROUTES (1 – 9) ABOVE INTO MANGOSUTHU HIGHWAY THEN.

10, (A.) EMAWELENI: LEFT INTO ROAD NO, 2003 AND PROCEED TO EMAWELENI AND RETURN TO UMLAZI. STATION ALONG ANY OF THE ROUTES

10. (B.) UMSHIYENI HOSPITAL: LEFT INTO A ROAD LEADING TO EMSHIYENI HOSPITAL DROPPING OFF AND PICKING UP PASSENGERS AND RETURN TO UMLAZI STATION ALONG ANY OF THE ROUTES ABOVE.

10. (C.) EZIMBUZINI TAXI RANK: RIGHT INTO VENI YENI ROAD, INTO ROAD NO. 12, INTO OLD SOUTH COAST ROAD, TO REUNION STATION TO DROP OFF PASSÉNGERS AND RETURN ALONG OLD SOUTH COAST ROAD, INTO ROAD NO. 12 AND PROCEED TO EZIMBUZINI TAXI RANK

RETURN.

FROM EZIMBUZINI TAXI RANK, INTO ROAD NO. 12 INTO VENI YENI, MANGOSUTHU HIGHWAY AND PROCEED ALONG ANY OF ROUTES (1-9) ABOVE.

10 (D.) UMLAZI TO DURBAN: (I) PINE STREET NORTH TAXI RANK: INTO THE M4, RIGHT INTO WEST STREET, FIELD STREET, PINE STREET

(II) UNIVERSITY AVENUE TAXI RANK: INTO M4, LEFT INTO MOORE ROAD, WARWICK AVENUE, ALICE STREET, RIGHT INTO GREY STREET, PINE, RUSSEL. LEOPOLD ROAD, MARKET, SERVICE ROAD, UNIVERSITY AVENUE T/R.

(III) POINT ROAD: WEST STREET, RIGHT INTO POINT ROAD, RIGHT INTO BAY TERRACE, RIGHT INTO SHEPSTONE STREET, LEFT INTO PINE STREET TO PINE STREET OR UNIVERSITY AVENUE TAXI RANK.

(IV) DALTON TAXI RANK: M4 (SOUTHERN FREEWAY), LEFT EDWIN SWALES OFF-RAMP, RIGHT INTO SOUTH COAST ROAD, INTO EDWIN SWALES VC DRIVE, INTO UMBILO ROAD, GALE STREET, MOORE ROAD, RIGHT INTO SYDNEY ROAD / WILLIAMS ROAD TO DALTON TAXI RANK. ALTERNATIVELY SOUTH COAST ROAD, WISELY ROAD, MAYDON ROAD, LEFT INTO MOORE ROAD, INTOWILLIAMS ROAD / SYDNEY ROAD, INTO DALTON ROAD TAXI RANK.

(V) CLAIRWOOD:

(V) CLAIRWOOD VIA MONTCLAIR – MANGOSUTHU HIGHWAY, LEFT OLD SOUTH COAST ROAD, LEFT INTO PENDLEBURY ROAD, RIGHT INTO LEISCESTER ROAD, LEFT INTO KENYON HOWDEN ROAD, RIGHT INTO MONTCLAIR ROAD, RIGHT INTO WOOD ROAD, INTO ROLAND CHAPMAN DRIVE, RIGHT INTO BLAMEY ROAD, RIGHT INTO SOUTH COAST ROAD, MANGOSUTHU HIGHWAY UMLAZI.

(B) CLAIRWOOD – MANGOSUTHU HIGHWAY, OLD SOUTH COAST ROAD, SOUTH COAST ROAD, RIGHT INTO SIRDAR ROAD, AND RETURN ALONG SOUTH COAST ROAD, RIGHT INTO MANGOSUTHU HIGHWAY UMLAZI.

RESTRICTION: NO PICKING UP OF PASSENGERS WITHIN THE MONTCLAIR AREA FROM ENTERING PENDLEBURY ROAD UNTIL REACHING SOUTH COAST ROAD.

(A). MANGOSUTHU HIGHWAY, M4 (SOUTHERN FREEWAY), HIMALAYAS ROAD OFF-RAMP, RIGHT INTO DURANTA ROAD, LEFT INTO LANSDOWNE ROAD, RIGHT INTO LERWICK ROAD, LEFT INTO CHAMBERLAIN ROAD, LEFT INTO BLUFF ROAD, LEFT INTO SOUTH COAST ROAD OR RETURN ALONG SOME ROUTE TO UMLAZI.

(B).JACOBS VIA WERNA- MANGOSUTHU HIGHWAY, SOUTH COAST ROAD, RIGHT INTO HIMALAYAS ROAD, CONTINUE ALONG HIMALAYAS ROAD AND CONTINUE AS PER ROUTE (A)ABOVE.

12.15 2202IR2202IR00049518 - CHARTER SERVICE

2202 MAZZERIO AND RANK IN UMLAZI (M.N.R. UMLAZI WEST) TO POINTS WITHIN THE PROVINCE OF KWAZULU-NATAL ONLY. NO PICKING UP OR SETTING DOWN OF PASSENGERS EN ROUTE.



LGKZNG08-2022-MAY

REGION: ALL

Application Number: APP0140223

Applicant: TS MCHUNU 3) ID NO. 6007210518089 Association: NOT AVAILABLE

Existing Licence Holder: NOT APPLICABLE 5)

ID NO. NOT APPLICABLE

Type of application: NEW OPERATING LICENCE

Vehicle Type: MINIBUS

Region: UMGUNGUNDLOVU 11)

2) Gazette Number: LGKZNG08-2022-MAY

4) **Applicant Address:** IXOPO 3276

Existing Licence Holder Address: NOT APPLICABLE 6)

8) Operating Licence Number: NOTAVAILABLE

1 X 15 (SEATED) + 0 (STANDING) 10)

12.1

KZPRERC2867002 - SCHOLARS AND THEIR PERSONAL EFFECTS:
6 CIRCLE DRIVE, MORNINGSIDE TO NOAH'S ARK GATE
HOUSE NUMBER 6 CIRCLE DRIVE, MORNINGSIDE PICK-UP 3 LEARNERS PROCEED STRAIGHT AND TURN RIGHT TO JOIN NORTHWAY DRIVE, PROCEED HOUSE NUMBER 6 CIRCLE DRIVE, MORNINGSIDE PICK-UP 3 LEARNERS PROCEED STRAIGHT AND TURN RIGHT TO JOIN NORTHWAY DRIVE, PROCEED STRAIGHT AT GATSHENI RESIDENCE AND PICK-UP2 LERANERS, PROCEED STRAIGHT TURN RIGHT TO JOIN ROTHWAY DRIVE, PROCEED STRAIGHT TURN RIGHT TO JOIN ROTHWAY DRIVE, PROCEED STRAIGHT PASS CHRIST THE KING HOSPITAL, PROCEED STRAIGHT AT DROP-OFF AND DROP ALL LEARNERS AT LITTLE FLOWER HIGH SCHOOL, PROCEED STRAIGHT USING SAME ROAD PETER HAUF DRIVE PROCEED STRAIGHT TURN RIGHT TO JOIN CENTERNARY ROAD AT BUNNS RESIDENCE PICK-UP5 LEARNERS, PROCEED STRAIGHT TURN RIGHT TO JOIN MARGARET STREET, PROCEED STRAIGHT TURN RIGHT TO JOIN COMMERCIAL ROAD, PROCEED STRAIGHT AT IXOPO PRIMARY SCHOOL DROP-OFF ALL LEARNERS AT THE GATE, PROCEED STRAIGHT TURN RIGHT TO JOIN CHAPEL ROAD, PROCEED STRAIGHT TURN LEFT TO JOIN MARGARET STREET, PROCEED STRAIGHT TURN RIGHT TO JOIN CAMBER AND AT BUNNS RESIDENCE PICK-UP4 LEARNERS, PROCEED STRAIGHT CROSS R56, PROCEED STRAIGHT TURN LEFT TO JOIN VORTHWAT DRIVE, PROCEED STRAIGHT TO IXOPO STATE AIDE PRIMARY SCHOOL DROP-OFF ALL LEARNERS AT THE GATE, PROCEED STRAIGHT AT GATSHENI RESIDENCE PICK-UP5 LEARNERS, PROCEED STRAIGHT TO IXOPO STATE AIDE PRIMARY SCHOOL DROP-OFF ALL LEARNERS AT THE GATE, PROCEED STRAIGHT AND TRIVE, PROCEED STRAIGHT TO IXOPO STATE AIDE PRIMARY SCHOOL DROP-OFF ALL LEARNERS AT THE GATE, PROCEED STRAIGHT AND DROTH WAY DRIVE, PROCEED STRAIGHT TO IXOPO STATE AIDE PRIMARY SCHOOL DROP-OFF ALL LEARNERS AT THE GATE, PROCEED STRAIGHT AND DROTH WAY DRIVE, PROCEED STRAIGHT TO IXOPO STATE AIDE PRIMARY SCHOOL DROP-OFF ALL LEARNERS AT THE GATE, PROCEED STRAIGHT AND PROCEED STRAIGHT TO AND CROSS R56 TO JOIN CENTINAL ROAD, PROCEED STRAIGHT TO JOIN MARGARET STREET AND TURN RIGHT AND PROCEED STRAIGHT AND



LGKZNG08-2022-MAY

REGION: ALL

	Province of Kwazulu-Natal		
1)	Application Number: APP0140235	2)	Gazette Number: LGKZNG08-2022-MAY
3)	Applicant: M M NDZIMANDE ID NO. 6106155673089 Association: UMZIMKULU UNCEDO SERVICE TAXI ASSOCIATION	4)	Applicant Address: PO BOX 1116 HARDING KWA ZULU NATAL
5)	Existing Licence Holder: NOT APPLICABLE ID NO. NOT APPLICABLE	6)	4680 Existing Licence Holder Address: NOT APPLICABLE
7)	Type of application: NEW OPERATING LICENCE	8)	Operating Licence Number: LGKZN0503000522
9)	Vehicle Type: MINIBUS	10)	1 X 13 (SEATED) + 0 (STANDING)
11)	Region: HARRY GWALA		
12.1	3100LL2100D510047050 - UMZIMKULU TO MATATIELE FROM UMZIMKULU TAXI RANK TURN RIGHT JOIN R56 PASS CLYDESDALE PROCEED AND PASS IBISI TOWNSHIP, RIETVLEI LOCATION PROCEED AND TURN RIGHT JOIN R56 PASS WIMPY, PROCEED JOIN HOPE STREET PROCEED AND TURN LEFT JOIN R56 PASS CEDAVILLE PROCEED AND TURN RIGHT JOIN MARKET STREET TO MATATIELE TAXI RANK AND RETURN ON THE SAME ROUTE.		
12.2	3100LL21009Z10047056 - FROM UMZIMKULU TAXI RANK TURN RIGHT JOIN R576 PROCEED PASS CLYDSDALE J.S.S. PROCEED AND PASS IBISI/ SHIP PROCEED AND PASS RIETVLEI LOCATION PROCEED AND PASS NGQUMARHENI JUCTION PROCEED AND TURN RIGHT JOIN R56, PASS WIMPY PROCEED AND JOIN HOPE STREET TURN RIGHT JOIN DOWER STREET TO KOKSTAD TAXI RANK AND RETURN ON THE SAME ROUTE.		
12.3	3100LL21007710047955 - FROM UMZIMKULU TO DESTINATION :HARDING FROM UMZIMKULU TAXI RANK TURN RIGHT JOIN R56 PROCEED AND PASS CLYDESDALE PROCEED AND PASS IBISI TOWNSHIP PROCEED AND PASS RIETVLEI SECONDARY SENIOR SECONDARY SCHOOL PROCEED AND TURN RIGHT TO RIETVLEI TAXI RANK AND HOSPITAL THERE ARE DROP-OFF AND PICK-UPS RETURN BACK AND TURN RIGHT JOIN R56 PROCEED ABNO TURN LEFT AT MAGALELA JOIN N2 DROP -OFF AND PICK-UPS PROCEED AND TURN RIGHT JOIN MARCHISON STREET AND CROSS MASGRAVE STREET PROCEED AND TURN LEFT JOIN FIELD STREET TO HARDING TAXI RANK AND RETURN ON THE SAME ROUTE.		
12.4	3100LL12059J10047959 - FROM:UMZIMKULU TO JOHANNESBURG: FROM U RICHMOND PROCEED AND JOIN ALEXANDER ROAD TURN LEFT AND JOIN PROCEED JOIN HOWICK ROAD JOIN N3 PROCEED AND PASS HOWICK, MC RENEEN PROCEED AND PASS MENTROSE PROCEED JOIN N5 TURN RIGH WARDEN PROCEED AND PASS VILLIERS TOLL PLAZA PROCEED AND PAS: ARE DROP-OFFS AND JOIN N3 PROCEED AND TURN LEFT JOIN M2 TURN I THROUGH COMMISIONER STREET PROCEED AND TURN RIGHT JOIN RISS STREET TURN RIGHT TO (WEST GATE) SELBY, MARTIN STREET. THERE A PROCEED AND JOIN BREE STREET THERE ARE DROP-OFFS PROCEED TL STREET TURN LEFT JOIN WANDERERS STREET PROCEED AND TURN LEF ROUTE.	N CHIEF A DOI RIVER IT TO HAR S HILDELE LEFT TO C BIK STREE IRE DROP JRN LEFT	LBERT LUTHULI STREET PROCEED JOIN HOWICK ROAD JOIN N3 PROCEED AND PASS TIGELA PLAZA PROCEED AND PASS VAN RISMITH TAXI RANK, THERE ARE DROP-OFFS PROCEED JOIN N3 TO BURG PROCEED AND TURN LEFT TO VOLSRORUS TAXI RANK THERE CITYDEEP. THERE ARE DROP-OFFS PROCEED JOIN HARROW ROAD IT PROCEED TURN RIGHT JOIN DEVILLIERS STREET, TRUMPH OFFS PROCEED AND TURN LEFT JOIN MTEMI PILISO STREET JOIN RISSIK STREET PROCEED TURN RIGHT JOIN DEVILLIERS
12.5	3100LL8100JS10047961 - FROM:UMZIMKULU TO STANDERTON (SECUNDA) FROM UMZIMKULU TAXI RANK LEFT JOIN R56 PASS IXOPO PROCEED AND AND JOIN ALEXANDER ROAD TURN LEFT JOIN CHIEF ALBERT STREET PR PROCEED AND PASS HARRISMITH, WARDEN PROCEED TURN LEFT JOIN F R546 PROCEED AND PASS CHARLICILIES PROCEED AND TURN LEFT JOIN (BLUE TAXI RANK) AND RETURN ON THE SAME ROUTE.	PASS RIC OCEED AI	ND JOIN HOWICK ROAD JOIN NB PASS HOWICK, MOOI RIVER CEED TURN RIGHT JOIN R34 PASS VREDE STANDERTON AND JOIN
12.6	2100LL11002P10175687 - UMZIMKHHULU TO CARLETONVILLE.		
	FROM UMZIMKHULU TAXI RANK TURN LEFT AND JOIN R66 PASS IXOPO, R WARDEN, TOLL PLAZA PROCEED AND TURN LEFT JOIN R64 PROCEED AND TO BEKKESDAL TAXI RANK (DROP OFFS) AND RETURN TO R28 AND RETUI LIBANON MINE PROCEED AND TURN RIGHT JOIN NEW ROAD AND TURN L SAME ROUTE.	D TURN R RN LEFT F	IGHT JOIN R28 PROCEED AND CROSS N12 PROCEED TURN RIGHT PROCEED AND TURN RIGHT AND JOIN N12 PROCEED AND PASS
12.7	2202D4220B7500175689 - UMZIMKHULU TO SEKALANI.		

FROM UMZIMKHULU TAXI RANK TURN RIGHT JOIN P416 (R56) PROCEED AND PASS CLYDESDALE PROCEED AND PASS ETEMBI AND PASS IBISI PROCEED AND PASS RIETVLEI PROCEED AND PASS MAGLELA (MABER) PROCEED AND PASS INGELI FOREST MOTEL PROCEED AND TURN RIOGHT JOIN P750 PROCEED LANGEWANGHT OFFICES PROCEED AND PASS KWAFILE LOCATION PROCEED AND PASS REEDSDALE LOCATION PROCEED AND PASS KWAMADLATHU FARM PROCEED AND PASS ACAMBLE LOCATION TO UMZIMKHULU SEKALANI TAXI RANK (ON THE RIGHT) AND RETURN ON THE SAME ROUTE.NB.THERE ARE PICK UPS AND DROPOFFS ALONG THE WAY.

3)



GAZETTE

LGKZNG08-2022-MAY

REGION: ALL

) Application Number: APP0140238

Applicant: SD ZONDI ID NO. 7804135623088

Association: MOLWENI WYEBANK TAXI ASSOCIATION

5) Existing Licence Holder: LP MSIMANGA

ID NO. 8304265414084

7) Type of application: NORMAL TRANSFER

9) Vehicle Type: MINIBUS11) Region: DURBAN WEST

2) Gazette Number: LGKZNG08-2022-MAY

4) Applicant Address: P.O. BOX 1496 HILLCREST

6) Existing Licence Holder Address: 50 KLOOFLANDS

KLOOF 3610

8) Operating Licence Number: LGKZN1503000472

10) 1 X 15 (SEATED) + 0 (STANDING)

12.1 2206O52206OY00047572 - MOLWENI TO HILLCREST.

FROM MOLWENI TAXI RANK TURN RIGHT TO INANDA ROAD AND TURN LEFT OLD MAIN ROAD (R03) PROCEED TO A TAXI STOP NEAR BUS TOYOTA AND THEN TURN BACK AT ASHLEY DRIVE TO HILLCREST TAXI RANK AND RETURN TO MOLWENI BY THE SAME ROUTE.

12.2 2206O52206PE00047575 - MOLWENI TO WATERFALL.

FROM MOLWENI TAXI RANK, TURN RIGHT TO INANDA ROAD AND TURN LEFT TO LINK RD AND THEN TURN RIGHT TO ROCK ROAD AND THEN TURN RIGHT INTO INANDA ROAD AND DRIVE INTO WATERFALL TAXI RANK AND THEN BACK TO MOLWENI TAXI RANK ALONG THE SAME ROUTE.

12.3 2206NE2206RK00047577 - HILLCREST TO PINETOWN.

FROM HILLCREST TAXI RANK LEFT INANDA ROAD, LEFT OLD MAIN ROAD, TURN LEFT TO MI3 AND TURN LEFT TO OLD MAIN ROAD AND THEN TURN RIGHT TO ANDERSON ROAD AND INTO ANDERSON ROAD TAXI RANK AND RETURN TO HILLCREST TAXI RANK.

12.4 2206O52206OY00047578 - MOLWENI TO KLOOF.

FROM MOLWENI TAXI RANK TURN RIGHT TO INANDA ROAD AND TURN LEFT TO LINK ROAD AND TURN RIGHT INTO BRIDLE ROAD AND PROCEED PAST KRANSKLOOF NATURE RESERVE PROCEED ON KLOOF FALLS ROAD INTO CHURCH ROAD TURN RIGHT INTO OLD MAIN ROAD INTO VILLAGE SHOPPING CENTRE AND RETURN.

12.5 2206O52206LS00047579 - MOLWENI TO DURBAN.

FROM MOLWENI TAXI RANK TURN RIGHT TO INANDA ROAD, LEFT OLD MAIN ROAD THEN TURN LEFT INTO M3 AND LEFT INTO M3 AT PARADISE VALLEY AND PROCEED INTO DURBAN, TURN LEFT INTO BEREA ROAD NORTH, INTO OLD DUTCH ROAD, TURN RIGHT INTO MARKET ROAD, RIGHT INTO UNIVERSITY AVENUE, RIGHT TO LANCERS ROAD, RIGHT INTO WILLS ROAD PROCEED INTO THE ALLOCATED TAXI RANK.

RETURN

FROM WILLS ROAD TAXI RANK, RIGHT INTO WARWICK AVENUE / MARKET ROAD, LEFT INTO WEST STREET, LEFT INTO RUSSEL STREET AND PROCEED DIRECTLY TO THE WESTERN FREEWAY (NS) AND RETURN TO MOLWENI TAXI RANK ALONG THE SAME ROUTE IN THE OPPOSITE DIRECTION.

12.6 2206OZ2206PA00047581 - WYEBANK TO NEW GERMANY - PINETOWN AND RETURN.

FROM WYEBANK TAXI RANK TURN LEFT TO HILLTOP ROAD, AND TURN LEFT INTO CRESCENT THEN TURN RIGHT INTO HILLTOP ROAD, TURN RIGHT INTO WYEBANK ROAD, AND TURN LEFT INTO GLAMIS ROAD, THEN CROSS INTO SANDER ROAD AND TURN LEFT INTO CONVENTRY AVENUE AND LEFT INTO SHEPSTONE ROAD, RIGHT INTO BLES ROAD AND TURN RIGHT INTO CHELSEA AVENUE AND LEFT INTO ESCOM ROAD, LEFT INTO FALCON ROAD, RIGHT INTO OTTO VOLEK ROAD, THEN PROCEED ON STAPLETON ROAD, RIGHT INTO OLD MAIN ROAD, RIGHT INTO ESCOM ROAD, LEFT INTO SUFFERT STREET, RIGHT INTO MASON STREET, RIGHT INTO OPPENHEIMER STREET, LEFT INTO DEVON ROAD RIGHT INTO OPPENHEIMER STREET, RIGHT INTO BEVISS ROAD, LEFT INTO CHERRY ROAD, LEFT INTO HENWOOD ROAD AND TURN AROUND ON HENWOOD ROAD TO REJOIN CHERRY ROAD, LEFT INTO CHERRY

12.7 2206OZ2206RK00047582 - WYEBANK TO PINETOWN

8.1 FROM WYEBANK TAXI RANK TURN LEFT TO CIRCLE DRIVE, PROCEED AND TURN RIGHT TO ORCHID AVENUE AND TURN LEFT INTO DAISY LANE
AND TURN RIGHT INTO ALMOND AVENUE AND RIGHT INTO ALOE AVENUE AND LEFT INTO CHERRY ROAD, AND TURN RIGHT INTO CIRCLE DRIVE AND
RIGHT INTO WYEBANK ROAD AND TURN RIGHT INTO THUTHUKA DRIVE AND LEFT INTO WYEBANK ROAD, RIGHT INTO GNOD, LEFT UMUNGA
ROAD RIGHT MDONI CRESCENT, LEFT UMUNGA ROAD, RIGHT WYBANK ROAD THEN TURN LEFT INTO GLAMIS ROAD AND TURN RIGHT INTO GORDON
PIRRIE CRESCENT AND RIGHT INTO GLAMIS ROAD THEN TURN RIGHT INTO BOSSE STREET AND RIGHT INTO BOHMER ROAD CROSS INTO HIGH
STREET, TURN RIGHT INTO CAMPBELL ROAD WHICH BECOMES GLENUGIE ROAD AND TURN RIGHT INTO KINGS ROAD AND LEFT INTO ANDERSON
ROAD INTO ANDERSON ROAD TAXI RANK AND RETURN BY THE SAME ROUTE TO WYBANK TAXI RANK.

8.2 FROM WYBANK TAXI RANK TURN LEFT INTO UMUNGA ROAD, THEN TURN RIGHT INTO UMDONI CRESCENT AND TURN LEFT INTO UMUNGA ROAD AND LEFT INTO WYBANK ROAD, THEN LEFT INTO GLAMIS ROAD, TURN RIGHT INTO BOSSE STREET, RIGHT INTO BOMMER ROAD THEN CROSS INTO HIGH SREET AND RIGHT INTO MANORS ROAD AND RIGHT INTO DOONE ROAD, LEFT INTO BEARE DRIVE, CROSS TO JOIN FAIRVIEW CRESCENT AND RIGHT INTO FERNLEIGH ROAD LEFT INTO TYRONE SPY, RIGHT INTO PADFIELD ROAD AND LEFT INTO MANORS ROAD, TURN RIGHT INTO GLENUGIE ROAD AND TURN RIGHT INTO KINGS ROAD AND LEFT INTO ANDERSON ROAD TAXI RANK AND RETURN BY THE SAME ROUTE TO WYBANK TAXI RANK AND RETURN BY THE SAME ROUTE TO WYBANK TAXI RANK.

8.3 FROM WYBANK TAXI RANK TURN RIGHT INTO DAHLIA DRIVE, RIGHT INTO ZAMOKUHLE ROAD AND TURN RIGHT INTO ROCK AND TURN RIGHT INTO WYBANK ROAD, RIGHT INTO MARIEVALE DRIVE AND TURN RIGHT INTO KRANTZVIEW ROAD AND TURN LEFT INTO EDWIN SWALES ROAD AND PROCEED INTO KLOOFLANDS ROAD AND LEFT INTO BUCKINGHAM ROAD AND LEFT INTO EDWIN ROAD AND RIGHT INTO DAN PIENAAR ROAD, LEFT INTO AND RIGHT INTO HOPANGELE ROAD, TURN LEFT INTO ABELIA ROAD AND RIGHT INTO IMPANGELE ROAD, TURN LEFT INTO ABELIA ROAD AND RIGHT INTO CHURCH ROAD, PROCEED TO WILLINGDON AVENUE TURN RIGHT INTO PIONEER ROAD, PROCEED INTO OLD MAIN ROAD, AND TURN LEFT INTO OLD MAIN ROAD AND RIGHT INTO ANDERSON ROAD INTO ANDERSON TAXI RANK AND RETURN BY THE SAME ROUTE TO WYBANK TAXI RANK.

12.8 2206OZ2206R400049196 - WYEBANK AND WESTMEAD.

FROM WYEBANK TAXI RANK TURN RIGHT INTO FANNIN ROAD, PROCEED TO UMGABABA ROAD AND TURN BACK BY THE SAME ROAD AND TURN RIGHT INTO WYEBANK ROAD, PROCEED TO PIONEER ROAD, TURN LEFT INTO M13 AND RIGHT INTO RICHMOND ROAD, TURN RIGHT IN TRAFFORD ROAD, HILLCLIMB ROAD INTO GOODWOOD ROAD, PROCEED TO P.M.C. GROUP AND RETURN BY THE SAME ROUTE AND TURN RIGHT INTO HILLCLIMB ROAD, TURN LEFT INTO SUKUZA ROAD, TURN RIGHT INTO KYLAMI ROAD, TURN LEFT INTO CIRCUIT ROAD AND TURN LEFT INTO MALCOLM ROAD, TURN RIGHT INTO ALBERT ROAD, TURN LEFT INTO WESTMEAD ROAD AND TURN LEFT INTO ROAD, CROSS INTO OLD MAIN ROAD AND TURN RIGHT INTO ANDERSON ROAD INTO ANDERSON ROAD TAXI RANK AND RETURN TO WYEBANK ALONG THE SAME ROUTE.



LGKZNG08-2022-MAY REGION: ALL

12.9	2206OZ21004R00049197 - WYEBANK TO DURBAN.
	FROM MOLWENI TAXI RANK PROCEED BY WYBANK ROAD, TURN LEFT INTO GLAMIS ROAD, CROSS TO SANDER ROAD, TURN LEFT INTO CONVENTRY AVENUE, TURN RIGHT INTO SHEPSTONE ROAD, TURN LEFT INTO OLD MAIN ROAD, TURN RIGHT INTO STAPLETON ROAD, LEFT INTO M3 JOIN N3 TOWARDS DURBAN, LEFT INTO BEREA ROAD NORTH, PROCEED TO JOIN OLD DUTCH ROAD, RIGHT INTO MARKET ROAD, RIGHT INTO UNIVERSITY AVENUE, RIGHT INTO LANCERS LANE, RIGHT INTO WILLS ROAD AND RANK AT WILLS ROAD TAXI RANK. RETURN ALONG WARWICK AVENUE/MARKET ROAD, LEFT INTO WEST STREET, LEFT INTO RUSSEL STREET AND PROCEED DIRECTLY INTO WESTERN FREEWAY (N3)AND RETURN TO MOLWENI TAXI RANKALONG THE SAME ROUTE IN THE OPPOSITE DIRECTION.
12.10	2206RK2206RK00047568 - MOLWENI TO PINETOWN
	FROM MOLWENI TAXI RANK TURN RIGHT TO INANDA ROAD AND PROCEED PASS WATERFALL TO HILLCREST THEN TURN LEFT TO OLD MAIN ROAD AND LEFT TO M13 PROCEED AND TURN LEFT INTO OLD MAIN ROAD AND TURN RIGHT TO ANDERSON RD. INTO ANDERSON RD. TAXI RANK AND RETURN TO MOLWENI.
12.11	2206RK2206RK00047569 - MOLWENI TO NEW GERMANY
	FROM MOLWENI TAXI RANK TURN RIGHT TO INANDA ROAD PROCEED TURN LEFT OLD MAIN RD. AND TURN LEFT TO M3 AND TURN LEFT TO OLD MAIN ROAD IN PINETOWN AND TURN LEFT TO GLENUGIE RD. AND THEN TURN RIGHT TO LAUTH ROAD AND TURN LEFT TO CROMPTON STREET AND THEN LEFT TO SHEPSTONE RD. TO NEW GERMANY AND TURN AROUND AND RETURN BY THE SAME ROUTE.
12.12	2206RK2206R400047571 - MOLWENI TO WESTMEAD.
	FROM MOLWENI TAXI RANK TURN RIGHT TO INANDA RD. TURN LEFT OLD MAIN ROAD AND TURN LEFT TO M3 TURN RIGHT TO RICHMOND ROAD LEFT TO TRAFFORD ROAD LEFT TO ALEXANDER ROAD, LEFT ALEXANDER ROAD AND RETURN BY THE SAME ROUTE.



LGKZNG08-2022-MAY

REGION: ALL

Gazette Number: LGKZNG08-2022-MAY

Application Number: APP0140243

Applicant: ME MADONDA 3)

ID NO. 8410285401082
Association: WILLOWFONTEIN TAXI ASSOCIATION

Existing Licence Holder: MA MADONDO 5)

ID NO. 5504235248081

1333 MATHONSI DRIVE IMBALI UNIT 3 PIETERMARITZBURG

3201 **Existing Licence Holder Address:**

6) 1333 MATHONSI ROAD UNIT 3 IMBALI

Applicant Address:

PMB 3201

2)

4)

Type of application: DECEASED TRANSFER 7)

Vehicle Type: MINIBUS 9)

Operating Licence Number: LGKZN0403000146 8)

1 X 15 (SEATED) + 0 (STANDING) 10)

Region: UMGUNGUNDLOVU 11)

22068T22068T00137067 - WILLOWFONTEIN TO SLATTER STREET - PMB

KWANDLOVU

FROM (ORIGIN): WILLOWFONTEIN TAXI TERMINUS-WILLOWFONTEIN/Z356 (KPE0061)

TO (DESTINATION): SLATTER STREET TAXI TERMINAL (KP@023)
ROUTE: WILLOWFONTEIN,N48,UNNAMED ROAD,UNNAMED ROADN48, WILLOWFONTEIN, F.J.SITHOLE. SUTHERLAND MOSES MABHIDA (EDENDALE), LANGALIBALELE, RETIEF, PIETERMARITZ SLATTER.

FROM (ORIGIN): SLATTER STREET TAXI TERMINAL (KPC)023)

TO (DESTINATION): WILLOWFONTEIN TAXI TERMINUS-WILLOWFONTEIN/Z356 (KPE0061)
ROUTE: PIETERITZ, PINE, MOSES MABHIDA (EDENDALE, SUTHERLANS, F.J.SITHOLE, WILLWOFONTEIN.

ALTERNATIVE ROUTING: OUTBOUND A: PIETERMARITZ, WEST STREET BUS/TAXI STATION, WEST, JABU NDLOVU (LOOP)MOSES MABHIDA (EDENDALE), SUTHERLAND, F.J.SITHOLE, WILLOWFONTEIN

B:PIETERMARIZ, WEST STREET BUS/TAXI STATION, WEST BURGER, MOSES MABHIDA (EDENDALE SUTHERLAND, F.J.SITHOLE WILLOWFONTEIN C: PIETERMARIZ, WEST STREET BUS/TAXI STATION, WEST PRINCE ALFRED, CAMPSDRIFT, MOSES MABHIDA (EDENDALE) SUTHERLAND, F.J.SITHOLE WILLOWFONTEIN RESTRICTIONS:

ALONG WILLOWFONTEIN ROAD AND F.J. SITHOLE ROAD (FROM N10 TO SUNDERLAND ROAD), ONLY OFF-LOADING OF PASSENGERS IS PERMITTED. THE LOADING OF PASSENGERS ALONG THIS SECTION OF THE ROUTE IS NOT PERMITTED. SPECIAL CONDITIONS: DISPUTES AGAINST WILLOWFONTEIN TAXI ASSOCIATION:NONE.

22068T22068T00137068 - WILLOWFONTEIN TO SLATTER STREET - PMB

PHUPHA

FROM (ORIGIN): WILLOWFONTEIN TAXI TERMINUS - WILLOWFONTEIN/ Z356 (KPE0061)
TO: (DESTINATION): SLATTER STREET TAXI TERMINAL (KP@023) ROUTE: WILLOWFONTEIN, Z211 RETURN Z211, WILLOWFONTEIN, F.J.SITHOLE, SUTHERLAND, MOSES MABHIDA (EDENDALE), LANGALIBALELE (LONGMAKERT), RETIEF, PIETERMARITZ, SLATTER. OUTBOUND:

FROM (ORIGIN): SLATTER STREET TAXI TERMINAL (KPC0023)
TO (DESTINATION): WILLOWFONTEIN TAXI RANK TERMINUS - WILLOWFONTEIN/Z356 (KPE0061) ROUTE: PIETERMARITZ, PINE, MOSES MABHIDA (EDENDALE), SUTHERLAND, F.J. SITHOLE, WILLOWFONTEIN.

ALTERNATIVE ROUTING: OUTBOUND

A: PIETERMARITZ, WEST STREET BUS/TAXI STATION, WEST, JABU NDLOVU (LOOP), MOSES MABHIDA (EDENDALE), SUTHERLAND, F.J.SITHOLE,

WILLOWFONTEIN

WILLOWFUNITEIN.
B: PIETERMARITZ, WEST STREET BUS/TAXI STATION, WEST, BURGER, MOSES MABHIDA (EDENDALE), SUTHERLAND, F.J.SITHOLE, WILLOWFONTEIN.
C: PIETERMARITZ, WEST STREET BUS/TAXI STATION, WEST, PRINCE ALFRED, CAMPDRIFTT, MOSES MABHIDA (EDENDALE) SUTHERLAND

C: PIETEMARKITZ, WEST STREET BUS/TAXT STATION, WEST, FRINCE ALT RED, CANTED STATET, MOGES WEBTHER (ESTREET) STATET, FROM THE RESTRICTIONS:

ALONG WILLOWFONTEIN ROAD AND F.J.SITHOLE AND F.J.SITHOLE ROAD (FROM NO TO SUTHERLAND ROAD), ONLY OFF-LOADING OF PASSENGERS IS PERMITTED. THE LOADING OF PASSENGERS ALONG THIS SECTION OF THE ROUTE IS NOT PERMITTED.



LGKZNG08-2022-MAY **REGION: ALL**

12.3 22068T22068T00137070 - WILLOWFONTEIN TO SLATTER STREET - PMB

INBOUND.

WILLOWFONTEIN TAXI TERMINUS / Z356 (KPE0061) TO SLATTER STREET.
FROM WILLOWFONTEIN TAXI TERMINUS N48, Z255,Z248, WILLOWFONTEIN, F.J.SITHOLE, SUNDERLAND, MOSES MABHIDA (EDENDALE), LANGALIBALELE (LONGMARKET, RETIEF, PIETERMARITZ, SLATTER STREET.

FROM SLATTER STREET TAXI TERMINAL (KPC0023)ROUTE: PIETERMARITZ, PINE, MOSES MABHIDA (EDENDALE) SUTHERLAND, F.J.SITHOLE, WILLOWFONTEIN TAXI TERMINUS.

ALTERNATIVE ROUTING.

OUTBOUND

A. PIETERMARITZ, WEST STREET BUS/TAXI STATION, WEST, JABU NDLOVU, WEST, JABU NDLOVU(LOOP), MOSES MABHIDA (EDENDALE) SUNDERLAND F.J.SITHOLE, WILLOWFONTEIN, Z248, Z272, Z255, N48, WILLOWFONTEIN B. PIETERMARITZ, WEST STREET BUS / TAXI STATION, WEST BURGER, MOSES MABHIDA (EDENDALE, SUTHERLAND, F.J. SITHOLE, WILLOWFONTEIN, Z248, Z272, Z255, N48, WILLOWFONTEIN, Z248, Z272, Z255, N48, WILLOWFONTEIN, C. PIETERMARITZ, WEST STREET BUS/TAXI STATION, WEST, PRINCE ALFRED, CAMPSDRIFT, MOSES MABHIDA (EDENDALE)SUTHERLAND, F.J. SITHOLE, WILLOWFONTEIN, Z248, Z275, N49, WILLOWFONTEIN, Z2748, Z275, N49, WILLOWFONTEIN, Z2748, Z275, N49, WILLOWFONTEIN, Z2748, Z275, N49, WILLOWFONTEIN, Z2748, Z275, Z275,

WILLOWFONTEIN.

RESTRICTIONS:

ALONG WILLOWFONTEIN ROAD AND F.J. SITHOLE ROAD (FROM10H00 ON SUTHERLAND ROAD) ONLY OFF-LOADING OF PASSENGERS IS PERMITTED. THE LOADING OF PASSENGERS ALONG THIS SECTION OF THE ROUTE IS NOT PERMITTED. SPECIAL CONDITIONS: DISPUTES AGAINST WILLOWFONTEIN TAXI ASSOCIATION.

12.4 22068T22068T00137066 - WILLOWFONTEIN TO SLATTER STREET - PMB

KHUZWAYO

FROM WILLOWFONTEIN TAXI TERMINUS / Z356 (KPE0061) TO SLATTER STREET TAXI TERMINAL(KP00023).

FROM WILLOWFONTEIN, Z248, Z290 RETURN Z290, Z248, WILLOWFONTEIN F.J. SITHOLE, SUTHERLAND, MOSES MABHIDA (EDENDALE) LANGALIBALELE (LONGMARKET) RETIEF, PIETERMARITZ, SLATTER.

FROM SLATTER STREET TAXI TERMINAL(KPC0023) TO WILLOWFONTEIN TAXI TERMINUS / 2356 (KPE0061).

FROM SLATTER STREET, PIETERMARITZ, PINE, MOSES MABHIDA (EDENDALE) SUTHERLAND, F.J. SITHOLE, WILLOWFONTEIN.

ALTERNATIVE ROUTING.

OUTBOUND.

A. PIETERMARITZ, WEST STREET BUS/TAXI STATION, WEST, JABU NDLOVU (LOOP) MOSES MABHIDA (EDENDALE), SUNDERLAND,F.J. SITHOLE, WILLOWFONTEIN

B. PIETERMARITZ, WEST STREET BUS/TAXI STATION, WEST, BURGER, MOSES MABHIDA (EDENDALE),S UTHERLAND, F.J. SITHOLE, WILLOWFONTEIN C. PIETERMARITZ, WEST STREET BUS/TAXI STATION, WEST, PRINCE ALFRED, CAMPDRIFT, MOSES MABHIDA (EDENDALE) SUTHERLAND. F.J.SITHOLE WILLOWFONTEIN.

RESTRICTIONS: ALONG WILLOWFONTEIN ROAD AND F.J. SITHOLE ROAD (FROM10HOO ON SUTHERLAND ROAD), ONLY OFF LOADING OF PASSENGERS IS PERMITTED. THE LOADING OF PASSENGERS ALONG THIS SECTION OF THE ROUTE IS NOT PERMITTED. SPECIAL CONDITIONS: DISPUTES AGAINST WILLOWFONTEIN TAXI ASSOCIATION.

2)

3)



GAZETTE

LGKZNG08-2022-MAY

REGION: ALL

Application Number: APP0140249

Applicant: ME MADONDA

ID NO. 8410285401082
Association: WILLOWFONTEIN TAXI ASSOCIATION

Existing Licence Holder: MA MADONDO 5)

ID NO. 5504235248081

4) Applicant Address:

Gazette Number: LGKZNG08-2022-MAY

1333 MATHONSI DRIVE IMBALI UNIT 3 PIETERMARITZBURG 3201

Existing Licence Holder Address: 6)

1333 MATHONSI ROAD UNIT 3 IMBALI PMB 3201

Type of application: DECEASED TRANSFER 7)

Vehicle Type: MINIBUS 9)

Operating Licence Number: LGKZN0403002888 8)

1 X 13 (SEATED) + 0 (STANDING) 10)

Region: UMGUNGUNDLOVU 11)

22068T22068T00137067 - WILLOWFONTEIN TO SLATTER STREET - PMB 12.1

KWANDLOVU

FROM (ORIGIN): WILLOWFONTEIN TAXI TERMINUS-WILLOWFONTEIN/Z356 (KPE0061)

TO (DESTINATION): SLATTER STREET TAXI TERMINAL (KP@023)
ROUTE: WILLOWFONTEIN,N48,UNNAMED ROAD,UNNAMED ROADN48, WILLOWFONTEIN, F.J.SITHOLE. SUTHERLAND MOSES MABHIDA (EDENDALE), LANGALIBALELE, RETIEF, PIETERMARITZ SLATTER.

FROM (ORIGIN): SLATTER STREET TAXI TERMINAL (KPC)023)

FROM (ORIGIN): SLATIER STREET TAXT TERMINAL (KPW023)
TO (DESTINATION): WILLOWFONTEIN TAXT TERMINUS-WILLOWFONTEIN/Z356 (KPE0061)
ROUTE: PIETERITZ, PINE, MOSES MABHIDA (EDENDALE, SUTHERLANS, F.J.SITHOLE, WILLWOFONTEIN.

ALTERNATIVE ROUTING: OUTBOUND A: PIETERMARITZ, WEST STREET BUS/TAXI STATION, WEST, JABU NDLOVU (LOOP)MOSES MABHIDA (EDENDALE), SUTHERLAND, F.J.SITHOLE, WILLOWFONTEIN

B:PIETERMARIZ, WEST STREET BUS/TAXI STATION, WEST BURGER, MOSES MABHIDA (EDENDALE SUTHERLAND, F.J.SITHOLE WILLOWFONTEIN C: PIETERMARIZ, WEST STREET BUS/TAXI STATION, WEST PRINCE ALFRED, CAMPSDRIFT, MOSES MABHIDA (EDENDALE) SUTHERLAND, F.J.SITHOLE WILLOWFONTEIN RESTRICTIONS:

ALONG WILLOWFONTEIN ROAD AND F.J. SITHOLE ROAD (FROM N10 TO SUNDERLAND ROAD), ONLY OFF-LOADING OF PASSENGERS IS PERMITTED. THE LOADING OF PASSENGERS ALONG THIS SECTION OF THE ROUTE IS NOT PERMITTED. SPECIAL CONDITIONS: DISPUTES AGAINST WILLOWFONTEIN TAXI ASSOCIATION:NONE.

22068T22068T00137068 - WILLOWFONTEIN TO SLATTER STREET - PME

PHUPHA

FROM (ORIGIN): WILLOWFONTEIN TAXI TERMINUS - WILLOWFONTEIN/ Z356 (KPE0061)
TO: (DESTINATION): SLATTER STREET TAXI TERMINAL (KP@023) ROUTE: WILLOWFONTEIN, Z211 RETURN Z211, WILLOWFONTEIN, F.J.SITHOLE, SUTHERLAND, MOSES MABHIDA (EDENDALE), LANGALIBALELE (LONGMAKERT), RETIEF, PIETERMARITZ, SLATTER. OUTBOUND:

FROM (ORIGIN): SLATTER STREET TAXI TERMINAL (KPC0023)
TO (DESTINATION): WILLOWFONTEIN TAXI RANK TERMINUS - WILLOWFONTEIN/Z356 (KPE0061) ROUTE: PIETERMARITZ, PINE, MOSES MABHIDA (EDENDALE), SUTHERLAND, F.J. SITHOLE, WILLOWFONTEIN. ALTERNATIVE ROUTING:

A: PIETERMARITZ, WEST STREET BUS/TAXI STATION, WEST, JABU NDLOVU (LOOP), MOSES MABHIDA (EDENDALE), SUTHERLAND, F.J.SITHOLE,

WILLOWFONTEIN

WILLOWFUNITEIN.
B: PIETERMARITZ, WEST STREET BUS/TAXI STATION, WEST, BURGER, MOSES MABHIDA (EDENDALE), SUTHERLAND, F.J.SITHOLE, WILLOWFONTEIN.
C: PIETERMARITZ, WEST STREET BUS/TAXI STATION, WEST, PRINCE ALFRED, CAMPDRIFTT, MOSES MABHIDA (EDENDALE) SUTHERLAND F.J.SITHOLE, WILLOWFONTEIN.

F.J.SITHOLE, WILLOWFONTEIN.
RESTRICTIONS:
ALONG WILLOWFONTEIN ROAD AND F.J.SITHOLE AND F.J.SITHOLE ROAD (FROM NO TO SUTHERLAND ROAD), ONLY OFF-LOADING OF PASSENGERS
IS PERMITTED. THE LOADING OF PASSENGERS ALONG THIS SECTION OF THE ROUTE IS NOT PERMITTED.

22068T22068T00137069 - WILLOWFONTEIN TO SLATTER STREET - PMB

TOMU

INBOUND.
FROM (ORIGIN): WILLOWFONTEIN TAXI TERMINUS - WILLOWFONTEINIZ356 (KPE0061)
TO (DESTINATION): SLATTER STREET TAXI TERMINAL (KP@023) ROUTE: Z356, Z371, Z381, V359, Z356, WILLOWFONTEIN, F.J.SITHOLE, SUTHERLAND, MOSES MABHIDA (EDENDALE), LANGALIBALELE (LONGMARKET), RETIEF, PIETERMARITZ, SLATTER OUTBOUND:

FROM (ORIGIN): SLATTER STREET TAXI TERMINAL (KPC0023)
TO (DESTINATION): WILLOWFONTEIN TAXI TERMINUS - WILLOWFONTEIN/Z356 (KPE0061) ROUTE: PIETERMARITZ, PINE, MOSESE MABHIDA (EDENDALE), SUNDRILAND, F.J.SITHOLE WILLOWFONTEIN

WILLOWFONTEIN

WILLOW-ONTEIN
B: PIETERAMRITZ, WEST STREET BUS/ TAXI STATION, WEST BURGER, MOSES MABHIDA (EDENDALE), SUTHERLAND, F.J.SITHOLE, WILLOWFONTEIN
C: PIETERMARITZ, WEST STREET BUS/ TAXI STATION, WEST, PRINCE ALFRED, CAMPDRIFT, MOSES MABHIDA (EDENDALE)SUTHERLAND, F.J.SITHOLE,
WILLOWFONTEIN
RESTRICTIONS: ALONG WILLOWFONTEIN ROAD AND F.J.SITHOLE ROAD (FROM NIO TO SUNTHERLAND ROAD) ONLY OFF-LOADING OF PASSENGERS
IS PERMITTED. THE LOADING OF PASSENGERS ALONG THIS SECTION OF THE ROUTE IS NOT PERMITTED.



LGKZNG08-2022-MAY **REGION: ALL**

12.4 22068T22068T00137070 - WILLOWFONTEIN TO SLATTER STREET - PMB

INBOUND.

WILLOWFONTEIN TAXI TERMINUS / Z356 (KPE0061) TO SLATTER STREET.
FROM WILLOWFONTEIN TAXI TERMINUS N48, Z255,Z248, WILLOWFONTEIN, F.J.SITHOLE, SUNDERLAND, MOSES MABHIDA (EDENDALE), LANGALIBALELE (LONGMARKET, RETIEF, PIETERMARITZ, SLATTER STREET.

FROM SLATTER STREET TAXI TERMINAL (KPC0023)ROUTE: PIETERMARITZ, PINE, MOSES MABHIDA (EDENDALE) SUTHERLAND, F.J.SITHOLE, WILLOWFONTEIN TAXI TERMINUS.

ALTERNATIVE ROUTING.

OUTBOUND

A. PIETERMARITZ, WEST STREET BUS/TAXI STATION, WEST, JABU NDLOVU, WEST, JABU NDLOVU(LOOP), MOSES MABHIDA (EDENDALE) SUNDERLAND F.J.SITHOLE, WILLOWFONTEIN, Z248, Z272, Z255, N48, WILLOWFONTEIN B. PIETERMARITZ, WEST STREET BUS / TAXI STATION, WEST BURGER, MOSES MABHIDA (EDENDALE, SUTHERLAND, F.J. SITHOLE, WILLOWFONTEIN, Z248, Z272, Z255, N48, WILLOWFONTEIN, Z248, Z272, Z255, N48, WILLOWFONTEIN, C. PIETERMARITZ, WEST STREET BUS/TAXI STATION, WEST, PRINCE ALFRED, CAMPSDRIFT, MOSES MABHIDA (EDENDALE)SUTHERLAND, F.J. SITHOLE, WILLOWFONTEIN, Z248, Z275, N49, WILLOWFONTEIN, Z2748, Z275, N49, WILLOWFONTEIN, Z2748, Z275, N49, WILLOWFONTEIN, Z2748, Z275, N49, WILLOWFONTEIN, Z2748, Z275, Z275,

WILLOWFONTEIN.

RESTRICTIONS:

ALONG WILLOWFONTEIN ROAD AND F.J. SITHOLE ROAD (FROM10H00 ON SUTHERLAND ROAD) ONLY OFF-LOADING OF PASSENGERS IS PERMITTED. THE LOADING OF PASSENGERS ALONG THIS SECTION OF THE ROUTE IS NOT PERMITTED. SPECIAL CONDITIONS: DISPUTES AGAINST WILLOWFONTEIN TAXI ASSOCIATION.

12.5 22068T22068T00137066 - WILLOWFONTEIN TO SLATTER STREET - PMB

KHUZWAYO

FROM WILLOWFONTEIN TAXI TERMINUS / Z356 (KPE0061) TO SLATTER STREET TAXI TERMINAL(KP00023).

FROM WILLOWFONTEIN, Z248, Z290 RETURN Z290, Z248, WILLOWFONTEIN F.J. SITHOLE, SUTHERLAND, MOSES MABHIDA (EDENDALE) LANGALIBALELE (LONGMARKET) RETIEF, PIETERMARITZ, SLATTER.

FROM SLATTER STREET TAXI TERMINAL(KPC0023) TO WILLOWFONTEIN TAXI TERMINUS / 2356 (KPE0061).

FROM SLATTER STREET, PIETERMARITZ, PINE, MOSES MABHIDA (EDENDALE) SUTHERLAND, F.J. SITHOLE, WILLOWFONTEIN.

ALTERNATIVE ROUTING.

OUTBOUND.

A. PIETERMARITZ, WEST STREET BUS/TAXI STATION, WEST, JABU NDLOVU (LOOP) MOSES MABHIDA (EDENDALE), SUNDERLAND,F.J. SITHOLE, WILLOWFONTEIN

B. PIETERMARITZ, WEST STREET BUS/TAXI STATION, WEST, BURGER, MOSES MABHIDA (EDENDALE),S UTHERLAND, F.J. SITHOLE, WILLOWFONTEIN C. PIETERMARITZ, WEST STREET BUS/TAXI STATION, WEST, PRINCE ALFRED, CAMPDRIFT, MOSES MABHIDA (EDENDALE) SUTHERLAND. F.J.SITHOLE WILLOWFONTEIN.

RESTRICTIONS: ALONG WILLOWFONTEIN ROAD AND F.J. SITHOLE ROAD (FROM10HOO ON SUTHERLAND ROAD), ONLY OFF LOADING OF PASSENGERS IS PERMITTED. THE LOADING OF PASSENGERS ALONG THIS SECTION OF THE ROUTE IS NOT PERMITTED. SPECIAL CONDITIONS: DISPUTES AGAINST WILLOWFONTEIN TAXI ASSOCIATION.

CONTINUES ON PAGE 130 OF BOOK 2

Printed by and obtainable from the Government Printer, Bosman Street, Private Bag X85, Pretoria, 0001. Contact Centre Tel: 012-748 6200. eMail: info.egazette@gpw.gov.za Publications: Tel: (012) 748 6053, 748 6061, 748 6065



Vol: 16

KWAZULU-NATAL PROVINCE KWAZULU-NATAL PROVINSIE ISIFUNDAZWE SAKWAZULU-NATALI

Provincial Gazette • Provinsiale Koerant • Igazethi Yesifundazwe

(Registered at the post office as a newspaper) • (As 'n nuusblad by die poskantoor geregistreer) (Irejistiwee njengephephandaba eposihhovisi)

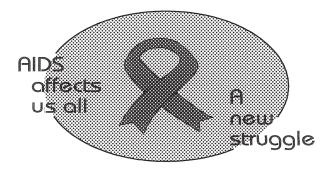
PIETERMARITZBURG

30 JUNE 2022 30 JUNIE 2022

UNIE 2022

Part 2 of 3

We all have the power to prevent AIDS



Prevention is the cure

AIDS HEWUNE

No: 2424

0800 012 322

DEPARTMENT OF HEALTH

N.B. The Government Printing Works will not be held responsible for the quality of "Hard Copies" or "Electronic Files" submitted for publication purposes







LGKZNG08-2022-MAY

REGION: ALL

Application Number: APP0140266

Applicant: IN MLANGENI 3) ID NO. 5911065506084 Association: NOT AVAILABLE

Existing Licence Holder: NOT APPLICABLE **ID NO.** NOT APPLICABLE

Type of application: NEW OPERATING LICENCE 7)

Vehicle Type: BUS 9)

Region: AMAJUBA 11)

2) Gazette Number: LGKZNG08-2022-MAY

4) **Applicant Address:** C954 OSIZWENI 2952

Existing Licence Holder Address: 6)

NOT APPLICABLE

Operating Licence Number: NOTAVAILABLE 8)

1 X 81 (SEATED) + 0 (STANDING) 10)

12.1

KZPRERC2867982 - SCHOLARS AND THEIR PERSONAL EFFECTS:

NO.0954 OSIZWENI TOWNSHIP TO PANORAMA COMBINED SCHOOL
STARTING POINT HOUSE NO.0954 OSIZWENI TOWNSHIP DRIVE STRAIGHT PASS STOP SIGN, DRIVE STRAIGHT TURN LEFT TO HOUSE NO.4404 BUS
STOP OSIZWENI TOWNSHIP PICK-UP NINE (9) CHILDREN, DRIVE STRAIGHT TURN LEFT DRIVE STRAIGHT TURN RIGHT TO HOUSE NO.450 BUS STOP
OSIZWENI TOWNSHIP PICK-UP TEN (10) CHILDREN, DRIVE STRAIGHT TURN RIGHT DRIVE STRAIGHT TURN DOSIZWENI
TOWNSHIP PICK-UP ELEVEN (11) CHILDREN, IN A SHORT DISTANCE TURN RIGHT TO HOUSE NO.7670 BUS STOP OSIZWENI
TOWNSHIP PICK-UP ELEVEN (11) CHILDREN, IN A SHORT DISTANCE TURN RIGHT TO HOUSE NO.7670 BUS STOP OSIZWENI TOWNSHIP PICK-UP
TWELVE (12) CHILDREN, DRIVE STRAIGHT REACH STOP SIGN TURN RIGHT TO HOUSE NO.810 BUS STOP OSIZWENI TOWNSHIP PICK-UP
TWELVE STRAIGHT REACH STOP SIGN TURN RIGHT TO HOUSE NO.810 BUS STOP OSIZWENI TOWNSHIP PICK-UP
FIGHT (8) CHILDREN, DRIVE STRAIGHT REACH A BEND DRIVE STRAIGHT TURN LEFT, DRIVE STRAIGHT REACH MILES ROBOTS DRIVE
STRAIGHT, DRIVE STRAIGHT PASS TWO (2) ROBOTS DRIVE STRAIGHT TO A ROBOT TURN RIGHT DRIVE STRAIGHT TURN LEFT,
DRIVE STRAIGHT TURN RIGHT DRIVE STRAIGHT TURN LIGHT DRIVE STRAIGHT TURN LIGHT DRIVE STRAIGHT TURN RIGHT DRIVE STRAIGHT
TURN LEFT TO HOPE HIGH SCHOOL DROP 30 LEANERRS, TURN LEFT DRIVE STRAIGHT TURN RIGHT DRIVE STRAIGHT
TURN LEFT TO HOPE HIGH SCHOOL DROP 30 LEANERRS, TURN LEFT DRIVE STRAIGHT TURN RIGHT DRIVE STRAIGHT
TURN LEFT TO HOPE HIGH SCHOOL DROP 30 LEANERRS, TURN LEFT DRIVE STRAIGHT TURN RIGHT DRIVE STRAIGHT
TURN LEFT TO HOPE HIGH SCHOOL DROP 30 LEANERRS, TURN LEFT DRIVE STRAIGHT TURN RIGHT DRIVE STRAIGHT
TURN LEFT TO HOPE HIGH SCHOOL DROP 30 LEANERRS, TURN LEFT DRIVE STRAIGHT TURN RIGHT DRIVE STRAIGHT
TURN LEFT TO HOPE HIGH SCHOOL DROP 30 LEANERRS, THEN DRIVE BACK HOME. IN THE AFTERNOON I USE THE SAME ROUTE TO PICK-UP
LEARNERS AND DROP LEARNERS AT THEIR HOMES. LEARNERS AND DROP LEARNERS AT THEIR HOMES.



LGKZNG08-2022-MAY

REGION: ALL

Application Number: APP0140268

Applicant: IN MLANGENI 3) ID NO. 5911065506084 Association: NOT AVAILABLE

Existing Licence Holder: NOT APPLICABLE **ID NO.** NOT APPLICABLE

Type of application: NEW OPERATING LICENCE 7)

Vehicle Type: BUS 9)

Region: AMAJUBA 11)

2) Gazette Number: LGKZNG08-2022-MAY

4) **Applicant Address:** C954 OSIZWENI 2952

Existing Licence Holder Address: 6)

NOT APPLICABLE

Operating Licence Number: NOTAVAILABLE 8)

1 X 62 (SEATED) + 14 (STANDING) 10)

12.1

KZPERC2867933 - SCHOLARS AND THEIR PERSONAL EFFECTS:
NO.0954 OSIZWENI TOWNSHIP TO SURYAVILLE PRIMARY SCHOOL
STARTING POINT HOUSE NO.0954 OSIZWENI TOWNSHIP NEWCASTLE DRIVE STRAIGHT PASS STOP SIGN, DRIVE STRAIGHT TURN IEFT TO HOUSE
NO.C.801 BUS STOP OSIZWENI TOWNSHIP PICK-UP FEN (10) CHILDREN, DRIVE STRAIGHT TURN LEFT DRIVE STRAIGHT TURN RIGHT TO HOUSE
NO.C.801 BUS STOP OSIZWENI TOWNSHIP PICK-UP SEVEN (7) CHILDREN, DRIVE STRAIGHT TURN RIGHT TO HOUSE NO.C705 MSOMI
BUSS STOP OSIZWENI TOWNSHIP PICK-UP FIVE (5) CHILDREN, IN A SHORT DISTANCE TURN RIGHT TO HOUSE NO.C710 BUS STOP OSIZWENI
TOWNSHIP PICK-UP FIFTEEN (15) CHILDREN, DRIVE STRAIGHT REACH STOP SIGN TURN RIGHT TO HOUSE NO.A22 BUS STOP OSIZWENI TOWNSHIP
PICK-UP FIVE (5) CHILDREN, DRIVE STRAIGHT REACH STOP SIGN TURN RIGHT TO HOUSE NO.1540 BUS STOP OSIZWENI
TOWNSHIP PICK-UP SIX (6) CHILDREN, DRIVE STRAIGHT REACH A BEND DRIVE STRAIGHT TO A ROBOT TURN LEFT TO HOUSE NO.1540 BUS STOP OSIZWENI
TOWNSHIP PICK-UP SIX (6) CHILDREN, DRIVE STRAIGHT REACH A BEND DRIVE STRAIGHT TO A ROBOT TURN LEFT TO HOUSE NO.1540 BUS STOP OSIZWENI
TOWNSHIP PICK-UP SIX (6) CHILDREN, DRIVE STRAIGHT REACH A BEND DRIVE STRAIGHT TO A ROBOT TURN LEFT TO HOUSE NO.1540 BUS STOP OSIZWENI
TOWNSHIP PICK-UP SIX (6) CHILDREN, DRIVE STRAIGHT REACH A BEND DRIVE STRAIGHT TO A ROBOT TURN LEFT TO ROBOT, TURN RIGHT DRIVE STRAIGHT PASS TWO (2)
ROBOTS DRIVE STRAIGHT TO MATHUKUZA GARAGE, DRIVE STRAIGHT WILL REACH A BEND DRIVE STRAIGHT TO ROBOT, TURN RIGHT DRIVE
STRAIGHT, AT THE END OF THE ROAD TURN RIGHT, DRIVE STRAIGHT PASS FIRST ROBOT ON THE SECOND ROBOT TURN RIGHT TO S.E. VAWDA
PRIMARY SCHOOL DROP 25 LEARNERS, TURN LEFT DRIVE STRAIGHT TURN LEFT REACH A ROBOT TURN RIGHT DRIVE STRAIGHT TO SURYAVILLE
PRIMARY SCHOOL DROP 25 LEARNERS, THEN DRIVE STRAIGHT TURN LEFT REACH A ROBOT TURN RIGHT DRIVE STRAIGHT TO SURYAVILLE
PRIMARY SCHOOL DROP 25 LEARNERS, THEN DRIVE STRAIGHT TURN LEFT REACH A ROBOT TURN RIGHT DRIVE STRAIGHT TO SURYAVILLE
PRIMARY SCHOOL DROP 25 LEARNERS THEN DRIVE BRACK HOME. IN THE AFTERNOON I USE THE SA PRIMARY SCHOOL DROP 33 LEARNERS THEN DRIVE BACK HOME. IN THE AFTERNOON I USE THE SAME ROUTE TO PICK-UP LEARNERS AND DROP LEARNERS AT THEIR HOMES.



LGKZNG08-2022-MAY

REGION: ALL

Application Number: APP0140270

Applicant: IN MLANGENI 3) ID NO. 5911065506084 Association: NOT AVAILABLE

Existing Licence Holder: NOT APPLICABLE **ID NO.** NOT APPLICABLE

Type of application: NEW OPERATING LICENCE 7)

Vehicle Type: BUS 9)

Region: AMAJUBA 11)

2) Gazette Number: LGKZNG08-2022-MAY

4) **Applicant Address:** C954 OSIZWENI 2952

Existing Licence Holder Address: 6)

NOT APPLICABLE

Operating Licence Number: NOTAVAILABLE 8)

1 X 63 (SEATED) + 21 (STANDING) 10)

12.1

KZPRERC2867835 - SCHOLARS AND THEIR PERSONAL EFFECTS:

NO.C954 OSIZWENI TOWNSHIP TO LENNOXTON PRIMARY SCHOOL
STARTING POINT HOUSE NO.C954 OSIZWENI TOWNSHIP DRIVE STRAIGHT PASS STOP SIGN, DRIVE STRAIGHT TURN LEFT TO HOUSE NO.221 BUS
STOP OSIZWENI TOWNSHIP PICK-UP EIGHT (8) CHILDREN, DRIVE STRAIGHT TURN LEFT DRIVE STRAIGHT TURN, RIGHT TO HOUSE NO.232 BUS STOP
OSIZWENI TOWNSHIP PICK-UP FIVE (5) CHILDREN, DRIVE STRAIGHT TURN RIGHT TO HOUSE NO.241 BUS STOP OSIZWENI
TOWNSHIP PICK-UP FOUR (4) CHILDREN, IN A SHORT DISTANCE TURN RIGHT TO HOUSE NO.250 BUS STOP OSIZWENI TOWNSHIP PICK-UP NINE (9)
CHILDREN, DRIVE STRAIGHT REACH STOP SIGN TURN RIGHT TO HOUSE NO.422 BUS STOP OSIZWENI TOWNSHIP PICK-UP NINE (9) CHILDREN, DRIVE
STRAIGHT REACH STOP SIGN TURN RIGHT DRIVE STRAIGHT TURN LEFT TO HOUSE NO.553 BUS STOP OSIZWENI TOWNSHIP PICK-UP FIVE (5)
CHILDREN, DRIVE STRAIGHT REACH A BEND DRIVE STRAIGHT TO A ROBOT TURN LEFT, DRIVE STRAIGHT REACH MILES ROBOTS DRIVE STRAIGHT,
DRIVE STRAIGHT PASS TWO (2) ROBOTS DRIVE STRAIGHT TO MATHLIVIZA GARAGE, DRIVE STRAIGHT UNTIL REACH A BEND DRIVE STRAIGHT TO
ROBOT, TURN RIGHT DRIVE STRAIGHT PASS NEWCASTLE MALL, PASS TWO (2) ROBOTS TURN LEFT ON THE THIRD ROBOT IN A SHORT DISTANCE
PASS ROAD CIRCLE DRIVE STRAIGHT AT THE END OF THE ROAD TURN RIGHT, DRIVE STRAIGHT TURN LEFT CACH A ROBOT TURN RIGHT DRIVE
STRAIGHT TO S.E.VAWDA PRIMARY SCHOOL DROP20 LEARNERS, TURN LEFT DRIVE STRAIGHT TURN LEFT REACH A ROBOT TURN RIGHT DRIVE
STRAIGHT TO LENNOXTON PRIMARY SCHOOL DROP20 LEARNERS, TURN LEFT DRIVE STRAIGHT TURN LEFT REACH A ROBOT TURN RIGHT DRIVE
STRAIGHT TO LENNOXTON PRIMARY SCHOOL DROP20 LEARNERS THEN DRIVE STRAIGHT TURN LEFT REACH A ROBOT TURN RIGHT DRIVE
STRAIGHT TO LENNOXTON PRIMARY SCHOOL DROP20 LEARNERS THEN DRIVE STRAIGHT TURN LEFT REACH A ROBOT TURN RIGHT DRIVE
STRAIGHT TO LENNOXTON PRIMARY SCHOOL DROP20 LEARNERS THEN DRIVE STRAIGHT TURN LEFT REACH A ROBOT TURN RIGHT DRIVE
STRAIGHT TO LENNOXTON PRIMARY SCHOOL DROP20 LEARNERS THEN DRIVE STRAIGHT TURN LEFT REACH A ROBOT TURN RIGHT TORICE
STRAIGHT TO LE UP LEARNERS AND DROP LEARNERS AT THEIR HOMES.



LGKZNG08-2022-MAY

REGION: ALL

3) Applicant: MS MAKHUNGA ID NO. 7906275697085

Association: ESIKHAWINI TAXI ASSOCIATION

Existing Licence Holder: NOT APPLICABLE **ID NO.** NOT APPLICABLE 5)

Type of application: NEW OPERATING LICENCE 7)

Vehicle Type: MINIBUS 9)

11) Region: KING CETSHWAYO

Gazette Number: LGKZNG08-2022-MAY 2)

4) **Applicant Address:** .O. BOX 1814 EMPANGENI

3880

Existing Licence Holder Address: 6)

NOT APPLICABLE

Operating Licence Number: NOTAVAILABLE

1 X 15 (SEATED) + 0 (STANDING) 10)

2207YW2207W300050647 - ESIKHAWINI TO RICHARDSBAY

DEPART ESIKHAWINI TAXI RANK, TURN LEFT INTO MTHOMBONI ROAD, RIGHT INTO MDLEBE MPUMA (EAST), INTO MELONI (月06). CARRY STRAIGHT DOWN THE B10 (P106), PAST MADLANKALA, TURN RIGHT INTO R34 (JOHN ROSS PARKWAY), TURN LEFT WEST CENTRAL ARTERIAL CARRY STRAIGHT INTO BULLION BOULEVARD, THEN TURN LEFT INTO TAXI CITY RANK RICHARDSBAY, RETURN ALONG THE SAME ROUTE.

8)

2207YW2207W300050648 - ESIKHAWINI TO RICHARDS BAY VIA ALTON 12.2

2. DEPART ESIKHAWINI RANK, LEFT INTO MTHOMBONI ROAD, RIGHT INTO MDLEBE MPUMA (EAST), INTO MELONI (P106), CARRY ON STRAIGHT DOWN THE B10 (P106), PAST MADLANKALA, TURN RIGHT INTO R34 (JOHN ROSS PARKWAY), TURN RIGHT INTO ALUMINA ALLEE,100 METRES AWAY FROM THE ROAD, OFF LOADING AT BUS STOP (MARINGINI), RETURN. STRAIGHT ACROSS ALUMINA ALLEE, OFF LOADING AT AMALGAMATED, ENGINE GARAGE, IKHWEZI DEPORT BELL, SHELL GARAGE, ZCBF, DOLLAR DRIVE, TURN RIGHT AND LEFT INTO BULLION BOULEVARD AND TURN LEFT INTO TAXI RANK RICHARDSBAY, AND RETURN ALONG THE SAME

ROUTE

12.3 2207YW2207W300050655 - ESIKHAWINI (MPEMBENI) TO RICHARDS BAY

DEPART ESIKHAWINI TAXI RANK, TURN RIGHT INTO MTHOMBONI ROAD, CARRY STRAIGHT ACROSS MDLEBE MPUMA ROBOTS ALONG 1887 TO MPEMBENI (LEXON TEA ROOM), TURN BACK ALONG 1887, STRAIGHT DOWN THE B10 (P106), PAST MADLANKALA, TURN RIGHT INTO R34 (JOHN ROSS PARKWAY), TURN LEFT INTO WEST CENTRAL ARTERIAL, CARRY STRAIGHT TO BULLION BOULEVARD, THEN LEFT INTO TAXI CITY RANK RICHARDSBAY ALONG THE SAME ROUTE.

2207YW2207XJ00050650 - ESIKHAWINI TO EMPANGENI RAIL 12.4

DEPART ESIKHAWINI RANK, TURN LEFT INTO MTHOMBONI ROAD, CARRY STRAIGHT INTO D1567, TURN RIGHT INTO N2 (FREEWAY), TURN LEFT INTO R34 (JOHN ROSS PARKWAY), STRAIGHT INTO TANNER ROAD, OFF LOADING AT KENTUCKY, POST OFFICE, EMRICMOTORS AND TURN LEFT INTO B RANK, OFF LOADING THEN TURN INTO MAIN ROAD, TURN LEFT AND RIGHT GRANTHAM HIGHWAY, BACK INTO R34, TURN RIGHT INTO MAXWELL STREET, THEN LEFT INTO LOT63 TAXI RANK, TURN RIGHT INTO B, (RGOYA KOADS) STRAIGHT TO EMPANGNI CIRCLE, LEFT INTO TANNER ROAD, THEN RIGHT INTO B-RANK, TURN RIGHT INTO TANNER ROAD, TURN LEFT INTO R34, RIGHT INTO MAXWELL STREET, LEFT INTO LOT63, TAXI RANK EMPANGENI AND RETURN ALONG THE SAME ROUTE.

12.5 2207YW2207XJ00050654 - ESIKHAWINI TO EMPANGENI LOT63

DEPART ESIKHAWINI RANK, TURN LEFT INTO MTHOMBONI ROAD, STRAIGHT INTO D1567, TURN RIGHT INTO N2, LEFT INTO R34 (JOHN ROSS PARKWAY), STRAIGHT INTO MAIN ROAD, OFF LOADING AT SPEEDY, TURN LEFT INTO PRESIDENT SWART AVENUE, OFF LOADING AT CENTRAL PARK, TOTAL GARAGE, TURN RIGHT INTO MAXWELL STREET, THEN LEFT INTO LOT63 TAXI RANK EMPANGENI AND RETURN ALONG THE SAME ROUTE.

12.6 2207YW2207XJ00050657 - ESIKHAWINI (PORT DUNFORD) TO EMPANGENI

DEPART ESIKHAWINI RANK TO PORT DUNFORD, ALONG 1537 TO KWAMOLI TEA ROOM AND TURN BACK ALONG 1537, TURN LEFT INTO D1597, STRAIGHT TO MASONGO X ROADS, TURN LEFT INTO MDLEBE MPUMA, RIGHT INTO MELONI (P106), CARRY STRAIGHT DOWNTHE B10 (P106), PAST MADLANKAL, TURN LEFT INTO R34 (JOHN ROSS PARKWAY), TURN LEFT INTO TANNER ROAD, OFFLOADING AT KENTUCKY, POST OFFICE, EMRIC MOTORS, LEFT INTO B-RANK, BACK INTO MAIN ROAD, LEFT AND RIGHT INTO GRANTAM HIGHWAY, TURN RIGHT INTO MAXWELL STREET, THEN LEFT INTO LOT 63 TAXI RANK EMPANGNI, AND RETURN ALONG THE SAME ROUTE.

2207YW220B8L00179114 - ESIKHAWINI TO KWADLANGEZWA. 12.7

FROM ESIKHAWINI AND THEREAFTER TURNING INTO MTHOMBONI ROAD ACROSS THE ROBOTS AND CARRYING STRAIGHT DI567 AND STRAIGHT ACROSS P2 (NGOYE ROAD) AND STRAIGHT INTO D361 AND THERE AFTER TURNING RIGHT TO UNGOYE UNIVERSITY, KWADLANGEZWA TAXI RANK (POST OFFICE) PICKING UP PASSENGERS AT KWADLANGEZWA TAXI RANK AND RETURN ALONG THE SAME ROUTE IN RESPECT OF ETA AND THE ROUTE DEPARTING KWADLANGEZWA TAXI RANK TO POST OFFICE, MFUNDO STREET, PICK UP AND DROP OFF PASSENGERS, STRAIGHT TO CROSS ROAD R102 TO ESIKHAWINI TAXI RANK SITUATED AT MTHOMBENI ROAD DROP OFF AND PICK UP, PASSENGERS AT ESIKHAWINI TAXI RANK AND RETURN ALONG THE SAME ROUTE IN RESPECT OF KTA, THE RETURN ROUTE FOR KTA SHALL EXACTLY BE SIMILAR AS THAT OF ETA BY DEFINITION.



LGKZNG08-2022-MAY

REGION: ALL

1) Application Number: APP0140337

3) Applicant: JL KHUMALO ID NO. 5906040900089

Association: KWAMNYANDU TAXI OWNERS ASSOCIATION

5) Existing Licence Holder: NOT APPLICABLE

ID NO. NOT APPLICABLE

7) Type of application: NEW OPERATING LICENCE

9) Vehicle Type: MINIBUS

11) Region: NINGIZMU 2

2) Gazette Number: LGKZNG08-2022-MAY

4) Applicant Address: BB1216 NANDI ROAD UMLAZI

4066

6) Existing Licence Holder Address:

NOT APPLICABLE

8) Operating Licence Number: LGKZN1203000776

10) 1 X 15 (SEATED) + 0 (STANDING)

12.1 2206QB21004R00049767 - UMLAZI SECTION Z TO DURBAN METRO

FROM Z RANK JOIN ROAD 2403 TO PHASE 4.5.6.7.8, LEFT INTO ROAD 2456 INTO ROAD 2474 AND RETURN ALONG ROAD 2456, RIGHT INTO ROAD 2403, RIGHT INTO 107159, RIGHT INTO SOUTH SPINAL ROAD, TURN INTO (MR60), UMBUMBULU ROAD TO Y SECTION PHILANI AREA AND RETURN, TURN LEFT INTO MR60, RIGHT INTO ROAD 2103 U SECTION, TURN LEFT INTO ROAD 2108, RIGHT INTO MAYIBUYE DRIVE, TURN LEFT INTO GUM TREE CRESCENT, JOIN MAYIBUYE DRIVE AND PROCEED AS PER ROUTE5.

12.2 2206QB21004R00049768 - UMLAZI SECTION Z TO DURBAN METRO

FROM Z RANK JOIN MKHIWANE STREET, LEFT INTO MAYIBUYE DRIVE, TURN RIGHT INTO ROAD1603, TURN RIGHT INTO UMDLEBE ROAD, RIGHT INTO BANANA ROAD, LEFT JOIN UMDLEBE ROAD, RIGHT INTO ROAD 1603 INTO ROAD 1703, 1702, UNIT 17, TURN RIGHT, JOIN MANGOSUTHU HIGHWAY AND IPROCEFD AS PER ROILTE 5

12.3 2206QB21004R00049765 - UMLAZI SECTION Z TO DURBAN METRO

FROM Z RANK, JOIN SPINAL ROAD, TURN RIGHT INTO SIMELNANE ROAD, TURN RIGHT INTO DINIZULU GROVE, TURN RIGHT INTO BHUBESI PLACE AA, TURN RIGHT INTO MUGABE ROAD, LEFT INTO SOUTH SPINAL ROAD AND PROCEED AS PER ROUTE 5.

12.4 2206QB21004R00049766 - UMLAZI SECTION Z TO DURBAN METRO

FROM Z RANK, JOIN SOUTH SPINAL ROAD, TURN RIGHT INTO CHICAGO CRESCENT AA AND RETURN RIGHT INTO SOUTH SPINAL ROAD TO CC SECTION, SOUTH SPINAL ROAD, TURN INTO BHAMBATHA STREET, TURN INTO SHAKA CIRCLE (BB). TURN RIGHT INTO BHAMBATHA STREET, TURN LEFT INTO JEQE LN, TURN RIGHT INTO MAFUKUZELA STREET, TURN LEFT INTO MSQHOBOZA CRESCENT, TURN LEFT INTO MYANDU ROAD, TURN RIGHT INTO NANDI ROAD, LEFT INTO MAFUKUZELA STREET, RIGHT INTO JEQE LN, LEFT INTO SOUTH SPINAL ROAD AND PROCEED AND PROCEED AS PER ROUTE 5.

12.5 2206QB21004R00049769 - UMLAZI SECTION Z TO DURBAN METRO

5.1. FROM Z RANK, JOIN SOUTH SPINAL ROAD, LEFT INTO ROAD 2631 INTO KING SENZANGAKHONA CLOSE AND RETURN RIGHT INTO SOUTH SPINAL ROAD, TURN RIGHT INTO ROAD 2403, INTO MAYIBUYE STREET, TURN LEFT INTO PHAMBILI ROAD, P SECTION, TURN RIGHT INTO MAYIBUYE DRIVE, TURN LEFT INTO ROAD 421 AND JOIN MANGOSUTHU HIGHWAY, V ROBOT, PASS EZIMBUZINI, PASS MSHIYENI HOSPITAL, PASS REUNION, JOIN MID, JOIN MAFREEWAY TO DURBAN INTO WEST STREET TO POINT ROAD, TURN LEFT INTO FILED STREET, TURN LEFT INTO PINE STREET, ALONG KINGSGATE TO MARKET, TO RANK101/50 AND RETURN ALONG THE SAME ROUTE IN REVERSE.

5.2. FROM Z RANK JOIN MKHIWANE STREET, LEFT INTOMAYIBUYE DRIVE, TURN RIGHT INTO ROAD1603, INTOEPHRAIM MDALA INTO MAPHUMULO ROAD, RIGHT INTOMANGOSUTHU HIGHWAY TO SOUTH COAST ROAD PASS WEMA, MOBENI, CLAIRWOOD, LEFT INTO EDWIN SWALES VCDRIVE RIGHT INTO SARNIA ROAD, INTO UMBILO ROAD, RIGHTINTO BEREA ROAD, LEFT INTO WARWICK AVENUE, RIGHT INTO ALICE STREET, RIGHT INTO MARKET ROAD AND PROCEED TO MARKET RANK 101/50, AND RETURN.

5.3. FROM MANGOSUTHU HIGHWAY, RIGHT INTO ROAD NO12 AND PROCEED TURNING LEFT INTO EZIMBUZINI TAXI RANK OR PROCEED JOINING OLD SOUTH COAST ROAD, RIGHT INTO SOUTH COAST ROAD, PROCEED TO JOIN M4 INKOSI ALBERTLUTHULI FREEWAY AND PROCEED TO RANK101/50.

5.4. FROM MANGOSUTHU HIGHWAY TURN LEFT INTO OFF RAMP "TO MSHIYENI HOSPITAL AND TURNING LEFT INTO AN ONRAMP TO MANGOSUTHU HIGHWAY INTO SOUTH COAST ROAD AND PROCEED TO THE M4 (INKOSI ALBERT LUTHULI FREEWAY). LEFT INTO MOORE ROAD OFF RAMP INTO WARWICK AVENUE, RIGHT INTO ALICE STREET, RIGHT INTO MARKET ROAD AND PROCEED TO RANKIO1/50 ON MARKET ROAD.

ALTERNATIVE

5.5. FROM M4 RIGHT INTO WEST STREET INTO POINT ROAD, RIGHT "INTO BAY TERRACE, RIGHT INTO STANGER STREET, LEFT INTO ORDNANCE ROAD, INTO LEOPARD STREET, INTO WARWICK AVENUE, RIGHT INTO ALICE STREET, RIGHT INTO MARKET ROAD AND PROCEED TO RANK01/50 ON MARKET ROAD AND RETURN SUBSTANTIALLY ALONG THE SAME ROUTE IN REVERSE.

5.6. FROM M4 LEFT INTO MOORE ROAD OFF RAMP INTO WARWICK "AVENUE, RIGHT INTO ALICE STREET, RIGHT INTO GREYSTREET, RIGHT INTO QUEEN STREET AND PROCEED TO RANK ON QUEEN OUTSIDE THE CATHEDRAL, RANK 101 AND RETURN SUBSTANTIALLY ALONG THE SAME ROUTE IN REVERSE.

12.6 21004R21004R00049788 - CAHRTER SERVICE

FROM KWAMNYANDU TAXI RANK TO POINTS WITHIN THE PROVINCE OF KWAZULU-NATAL ONLY. NO PICKING UP OR SETTING DOWN OF PASSENGER EN ROUTE.



LGKZNG08-2022-MAY

REGION: ALL

Application Number: APP0140372

3) Applicant: BM MSWELI ID NO. 8006205331084

Association: KWAMNYANDU TAXI OWNERS ASSOCIATION

5) Existing Licence Holder: NOT APPLICABLE

ID NO. NOT APPLICABLE

- 7) Type of application: NEW OPERATING LICENCE
- 9) Vehicle Type: MINIBUS
- 11) Region: NINGIZMU 2

- 2) Gazette Number: LGKZNG08-2022-MAY
- 4) Applicant Address: 18 TERN WAY WOODHAVEN

4004

- 6) Existing Licence Holder Address: NOT APPLICABLE
- 8) Operating Licence Number: LGKZN1203000911
- 10) 1 X 9 (SEATED) + 0 (STANDING)

12.1 2206QB21004R00049767 - UMLAZI SECTION Z TO DURBAN METRO

FROM Z RANK JOIN ROAD 2403 TO PHASE 4.5.6.7.8, LEFT INTO ROAD 2456 INTO ROAD 2474 AND RETURN ALONG ROAD 2456, RIGHT INTO ROAD 2403, RIGHT INTO 107159, RIGHT INTO SOUTH SPINAL ROAD, TURN INTO (MR60), UMBUMBULU ROAD TO Y SECTION PHILANI AREA AND RETURN, TURN LEFT INTO MR60, RIGHT INTO ROAD 2103 U SECTION, TURN LEFT INTO ROAD 2108, RIGHT INTO MAYIBUYE DRIVE, TURN LEFT INTO GUM TREE CRESCENT, JOIN MAYIBUYE DRIVE AND PROCEED AS PER ROUTES.

12.2 2206QB21004R00049768 - UMLAZI SECTION Z TO DURBAN METRO

FROM Z RANK JOIN MKHIWANE STREET, LEFT INTO MAYIBUYE DRIVE, TURN RIGHT INTO ROAD1603, TURN RIGHT INTO UMDLEBE ROAD, RIGHT INTO BANANA ROAD, LEFT JOIN UMDLEBE ROAD, RIGHT INTO ROAD 1603 INTO ROAD 1703, 1702, UNIT 17, TURN RIGHT, JOIN MANGOSUTHU HIGHWAY AND PROCEED AS PER ROUTE 5.

12.3 2206QB21004R00049765 - UMLAZI SECTION Z TO DURBAN METRO

FROM Z RANK, JOIN SPINAL ROAD, TURN RIGHT INTO SIMELNANE ROAD, TURN RIGHT INTO DINIZULU GROVE, TURN RIGHT INTO BHUBESI PLACE AA, TURN RIGHT INTO MUGABE ROAD, LEFT INTO SOUTH SPINAL ROAD AND PROCEED AS PER ROUTE 5.

12.4 2206QB21004R00049766 - UMLAZI SECTION Z TO DURBAN METRO

FROM Z RANK, JOIN SOUTH SPINAL ROAD, TURN RIGHT INTO CHICAGO CRESCENT AA AND RETURN RIGHT INTO SOUTH SPINAL ROAD TO CC SECTION, SOUTH SPINAL ROAD, TURN INTO BHAMBATHA STREET, TURN INTO SHAKA CIRCLE (BB). TURN RIGHT INTO BHAMBATHA STREET, TURN LEFT INTO JEQE LN, TURN RIGHT INTO MAFUKUZELA STREET, TURN LEFT INTO MSQHOBOZA CRESCENT, TURN LEFT INTO MYANDU ROAD, TURN RIGHT INTO NANDI ROAD, LEFT INTO MAFUKUZELA STREET, RIGHT INTO JEQE LN, LEFT INTO SOUTH SPINAL ROAD AND PROCEED AND PROCEED AS PER ROUTE 5.

12.5 2206QB21004R00049769 - UMLAZI SECTION Z TO DURBAN METRO

5.1. FROM Z RANK, JOIN SOUTH SPINAL ROAD, LEFT INTO ROAD 2631 INTO KING SENZANGAKHONA CLOSE AND RETURN RIGHT INTO SOUTH SPINAL ROAD, TURN RIGHT INTO ROAD 2403, INTO MAYIBUYE STREET, TURN LEFT INTO PHAMBILI ROAD, P SECTION, TURN RIGHT INTO MAYIBUYE DRIVE, TURN LEFT INTO ROAD 421 AND JOIN MANGOSUTHU HIGHWAY, V ROBOT, PASS EZIMBUZIN, PASS MSHIYENI HOSPITAL, PASS REUNION, JOIN MID, JOIN MA FREEWAY TO DURBAN INTO WEST STREET TO POINT ROAD, TURN LEFT INTO FIELD STREET, TURN LEFT INTO PINE STREET, ALONG KINGSGATE TO MARKET, TO RANK101/50 AND RETURN ALONG THE SAME ROUTE IN REVERSE.

5.2. FROM Z RANK JOIN MKHIWANE STREET, LEFT INTOMAYIBUYE DRIVE, TURN RIGHT INTO ROAD1603, INTOEPHRAIM MDALA INTO MAPHUMULO ROAD, RIGHT INTOMANGOSUTHU HIGHWAY TO SOUTH COAST ROAD PASS WEMA, MOBENI, CLAIRWOOD, LEFT INTO EDWIN SWALES VCDRIVE RIGHT INTO SARNIA ROAD, INTO UMBILO ROAD, RIGHTINTO BEREA ROAD, LEFT INTO WARWICK AVENUE, RIGHT INTO ALICE STREET, RIGHT INTO MARKET ROAD AND PROCEED TO MARKET RANK 101/50, AND RETURN.

5.3. FROM MANGOSUTHU HIGHWAY, RIGHT INTO ROAD NO12 AND PROCEED TURNING LEFT INTO EZIMBUZINI TAXI RANK OR PROCEED JOINING OLD SOUTH COAST ROAD, RIGHT INTO SOUTH COAST ROAD, PROCEED TO JOIN M4 INKOSI ALBERTLUTHULI FREEWAY AND PROCEED TO RANK101/50.

5.4. FROM MANGOSUTHU HIGHWAY TURN LEFT INTO OFF RAMP "TO MSHIYENI HOSPITAL AND TURNING LEFT INTO AN ONRAMP TO MANGOSUTHU HIGHWAY INTO SOUTH COAST ROAD AND PROCEED TO THE M4 (INKOSI ALBERT LUTHULI FREEWAY). LEFT INTO MOORE ROAD OFF RAMP INTO WARWICK AVENUE, RIGHT INTO ALICE STREET, RIGHT INTO MARKET ROAD AND PROCEED TO RANKIO1/50 ON MARKET ROAD.

ALTERNATIVE

5.5. FROM M4 RIGHT INTO WEST STREET INTO POINT ROAD, RIGHT "INTO BAY TERRACE, RIGHT INTO STANGER STREET, LEFT INTO ORDNANCE ROAD, INTO LEOPARD STREET, INTO WARWICK AVENUE, RIGHT INTO ALICE STREET, RIGHT INTO MARKET ROAD AND PROCEED TO RANK01/50 ON MARKET ROAD AND RETURN SUBSTANTIALLY ALONG THE SAME ROUTE IN REVERSE.

5.6. FROM M4 LEFT INTO MOORE ROAD OFF RAMP INTO WARWICK "AVENUE, RIGHT INTO ALICE STREET, RIGHT INTO GREYSTREET, RIGHT INTO QUEEN STREET AND PROCEED TO RANK ON QUEEN OUTSIDE THE CATHEDRAL, RANK 101 AND RETURN SUBSTANTIALLY ALONG THE SAME ROUTE IN REVERSE.



LGKZNG08-2022-MAY

REGION: ALL

Operating Licence Number: LGKZN1003001432

Gazette Number: LGKZNG08-2022-MAY

Existing Licence Holder Address:

1 X 15 (SEATED) + 0 (STANDING)

Applicant Address:

NOT APPLICABLE

PO BOX 29066

MUNSTER

Application Number: APP0140396

Applicant: IK CELE 3)

ID NO. 6207280424081
Association: BAMBANANI TAXI ASSOCIATION(KZN)

Existing Licence Holder: NOT APPLICABLE 5)

ID NO. NOT APPLICABLE

Type of application: NEW OPERATING LICENCE

Vehicle Type: MINIBUS Region: UGU-OGWINI

11)

12.1 2206FG220BGG00194259 - PORT EDWARD TO WOZA / NZIMAKWE ROUTE.

> FROM PORT EDWARD TAXI RANK TURN RIGHT INTO MAIN ROAD ROBOT, PROCEED F61 TOLL TOWARDS MARGATE, PROCEED F61 PALM BEACH, TURN LEFT TOWARDS IZINGOLWENI. NZIMAKWE ROAD ---TARR ROAD, PROCEED TO MUNSTER ROAD ?MUNSTER SHOPPING CENTRE, TURN RIGHT INTO IZINGOLWENI GRAVEL ROAD PASS JERICHO STORE PICK UP AND DROP OFF AT GATE STORE, THONGASI ROAD (\$097, TURN RIGHT D0861- WOZA ROAD, PROCEED STRAIGHT ALONG WOZA ROADD, TURN LEFT TO PORT EDWARD TAXI RANK.

2)

4)

6)

8)

10)

12.2 2206FG220BGG00194260 - PORT EDWARD - XOLO/ GCILIMA ROUTE

> FROM PORT EDWARD / XOLO/ GCILIMA ROUTEPORT EDWARD TAXI RANK TOWARDS XOLO ROUTE TRIBAL AREA. PORT EDWARD / IZINGOLWENI TARR ROAD, TURN RIGHT PENDUKA TOWARDS GCILIMA AND MARGATE TAXI RANK, PROCEED WITH GRAVEL ROAD --- PENDUKA MANZAMHLOPHE GRAVEL ROAD, PROCEED PASS JABULANI STORE D1095 GRAVEL XOLO SERVICE GRAVEL ROAD, PROCEED ALONG TOWARDS GCILIMA, KWA MKHIZE STORE DROP OFF AND PICK UP, TURN LEFT TO D1092 NKOTHANENI, TURN AROUND AT NKOTHANENI/THUTHUKA TAXI RANK, TURN RIGHT OKHUSHWINI GRAVEL ROAD, THOKOTHE ROAD SERVICE DELIHLAZO TAXI RANK, TURN AROUND SAME BACK

2206FG22067A00194261 - PORT EDWARD TO PORT SHEPSTONE 12.3

FROM PORT EDWARD TAXI RANK TURN RIGHT TO THE ROBOT, AT THE ROBOT TURN LEFT TO R1 AND PROCEED WITH R61 TOWARDS MUNSTER PICK UP AND DROP OFF AT MUNSTER, PROCEED TO TRAFALGAR PICK UP AND DROP OFF AND PROCEED TOWARDS SAN LAMEER PICK UP AND DROP OFF AND PROCEED TOWARDS SAN LAMEER PICK UP AND DROP OFF MARINA BEACH PROCEED TOWARDS SOUTHBROOM BUS STOP PICK UP AND DROP. PROCEED STRAIGHT WITH R61, TURN LEFT TO ALFORD ROAD AND TURN RIGHT WITH ALFORD TO R620, PROCEED WITH R62 MARINE DRIVE TO MANBAD PICK UP AND DROP OFF AT MANABA BUS STOP, PROCEED WITH MARINE DRIVE UVONGO PICK UP AND DROP OFF UVONGO BUS STOP, PROCEED TO ST MICHAELS PICK UP AND DROP OFF AT ST MICHAELS, PROCEED TO SHELLY BEACH STOP AT ABRI SPIES PICK UP AND DROP OFF, PROCEED WITH MARINE DRIVE TOWARDS MC DONALDS FARM STOP AND DROP OFF PORT SHEPSTONE TECHNIKON PROCEED WITH R61 TURN RIGHT AT QUARRY ROAD INTERSECTION TURN LEFT IN BAZLEY ROAD TURN LEFT IN RAZILEY ROAD TURN LEFT IN ROAD TURN LEFT IN RAZILEY ROAD TURN LEFT IN ROAD TURN LEFT IN ROAD TO THE BOARD.

12.4 2206EV2206EZ00194264 - MVUTSHINI TO MARGATE.

> FROM MVUTSHINI STAR POINTS TAXI RANK, PROCEED WITH GRAVEL ROAD TO MANKUNTSHANE PICK UP AT MBHELE BUS STOP, TURN RIGHT TO D1091 AT BANGUNI STORE PICK UP BANGUNI STORE, PROCEED THEN TURN LEFT INTO GRAVEL ROAD OATLANDS TOWARDS GAMALAKHE, TURN RIGHT INTO FASCADALE ROAD TO RAMSGATE PICK UP AND DROP OFF RAMSGATE TURN LEFT WITH 1620 TO MARGATE-PROCEED WITH MARINE DRIVE TURN RIGHT TO MARGATE TAXI RANK, SAME ROUTE BACK TO MVUTSHINI.

12.5 2206EO2206EZ00194265 - 8.GCILIMA ROUTE TO MARGATE.

> FROM GCILIMA TAXI RANK, GCILIMA ROAD, MARGATE SERVICE TURN LEFT NKAMPINI MBAMBI HIGH SCHOOL PICK UP AND DROP OFF, MQADI STOPPING ZONE TURN RIGHT D203 BHOKODISA, STOP AT MHLABULUNGILE SCHOOL. THANDOKUHLE / SHAKA STORE DROP OFF AND PICK UP PROCEED ALONG D203, TURN LEFT AT R61 TOWARDS MARGATE, TURN LEFT AT RAMSGATE TURN OFF, TURN LEFT IN MARINE DRIVE, TURN RIGHT INTO EMOYENI TAXI RANK, AND RETURN OPPOSITE ROUTE BACK.

12.6 220BGY2206EZ00194266 - .LAMONT ROUTE- MARGATE

> FROM MANKUNTSHANE RANK, TURN RIGHT GRAVEL ROAD D1091, STOP MLONDE HIGH SCHOOL, PROCEED ALONG D1091 GRAVEL ROAD, DLAMINI STOP PICK UP AND DROP OFF, MTHOMBOTHI SCHOOL STOPPING ZONE, PROCEED ALONG TO LUDIMALA CLINIC --- PICK UP AND DROP OFF ZONE, LAMONT BIG STOP? DROP OFF AND PICK UP? DIP TANK, TURN OFF TO SERVICE ROAD NGWEMABALA, TURN TOWARDS SUNDUZA TAXI RANK. USE THE SAME ROUTE BACK TO MARGATE TAXI RANK AND RETURN.

12.7 220BGG2206EZ00194262 - PORT EDWARD TO MARGATE

FROM PORT EDWARD TAXI RANK TURN RIGHT TO THE ROBOT, AT THE ROBOT TURN LEFT TO **R**1 AND PROCEED WITH R61 TOWARDS MUNSTER PICK UP AND DROP OFF AT MUNSTER, PROCEED TO TRAFALGAR PICK UP AND DROP OFF AND PROCEED TOWARDS SAN LAMEER PICK UP AND DROP OFF MARINA BEACH PROCEED TOWARDS SOUTHBROOM BUS STOP PICK UP AND DROP OFF, PROCEED STRAIGHT WITH **R61**, TURN LEFT TO ALFORD ROAD AND TURN RIGHT WITH ALFORD TO **R6**20, PROCEED WITH R620 TO EMOYENI TAXI RANK, SAME ROUTE BACK TO THE RANK.

2206EO2206EZ00194263 - GCILIMA TO MARGATE GCILIMA TAXI RANK

FROM GCILIMA R-D MARGATE, SERVICE TURN LEFT NKAMPINI-MBAMBI HIGH SCHOOL PICK UP DROP OFF MQADI STOPPING ZONE, TURN RIGHT D203-BHOKODISA, STOP AT MHLABULUNGILE SCHOOL, THANDOKUHLE STORE/SHAKA STORE DROP OFF AND PICK UP, PROCEED ALONG D203, TURN LEFT R61 TOWARDS MARGATE, TURN LEFT AT RAMSGATE TURN OFF, TURN RIGHT AT ALFORD AVENUE, TURN LEFT IN MARINE DRIVE, TURN INTO EMOYEI TAXI RANK, RETURN SAME BACK TO GCILIMA.

12.9 220BGG2206FG00194258 - PORT EDWARD / BRAEMAR/IZINGOLWENI/ MARGATE ROUTE

STARTING POINT – BREAMER ROAD, IZINGOLWENI, PORT EDWARD TURN LEFT INTO BREAMER ROAD. PROCEED ALONG BREAMER ROAD TOWARDS IZINGOLWENI, TURN RIGHT- GRAVEL ROAD BREAMER /NZIMAKWE ROAD, ENKONENI STORE- DROP OFF AND PICK UP, PROCEED ALONG GRAVEL ROAD – ENKONENI TOWARDS NZIMAKWE, PROCEED ALONG, PASS ENTABENI SCHOOL, PROCEED SOMPISI STORE, TURN LEFT 1861 TO WOZA, PROCEED TO BHAMBULA TAXI RANK, THONGASI ROAD TOWARDS PORT EDWARD, PROCEED PASS THONGASI SCHOOL, THONGASI TAXI RANK, BALULA ROAD, TURN RIGHT TOWARDS PORT EDWARD TAXI RANK, SAME ROUTINE BACK.



LGKZNG08-2022-MAY

REGION: ALL

Application Number: APP0140406

Applicant: TJ NKOSI ID NO. 8111075209087 Association: NOT AVAILABLE

Existing Licence Holder: NOT APPLICABLE ID NO. NOT APPLICABLE 5)

Type of application: NEW OPERATING LICENCE

Vehicle Type: BUS

3)

11) Region: UTHUKELA

Gazette Number: LGKZNG08-2022-MAY 2)

Applicant Address: P.O BOX 50284 OSIZWENI 4)

Existing Licence Holder Address: NOT APPLICABLE 6)

Operating Licence Number: NOTAVAILABLE 8)

1 X 36+ (SEATED) + 0 (STANDING) 10)

KZPRERC2867786 - FROM 26 HOUTKAPPER STREET ANIARY HILL, NEWCASTLE TO PRE ARRANGED PICK UP POINTS WITHIN THE PROVINCE OF KWAZULU NATAL AND RETURN. 12.1

3)



GAZETTE

LGKZNG08-2022-MAY

REGION: ALL

Application Number: APP0140407

Applicant: TJ NKOSI ID NO. 8111075209087 Association: NOT AVAILABLE

Existing Licence Holder: NOT APPLICABLE ID NO. NOT APPLICABLE 5)

Type of application: NEW OPERATING LICENCE

Vehicle Type: BUS

11) Region: AMAJUBA

Gazette Number: LGKZNG08-2022-MAY 2)

Applicant Address: P.O BOX 50284 OSIZWENI 4)

Existing Licence Holder Address: NOT APPLICABLE 6)

Operating Licence Number: NOTAVAILABLE 8)

1 X 36+ (SEATED) + 0 (STANDING) 10)

KZPRERC2867786 - FROM 26 HOUTKAPPER STREET ANIARY HILL, NEWCASTLE TO PRE ARRANGED PICK UP POINTS WITHIN THE PROVINCE OF KWAZULU NATAL AND RETURN. 12.1



LGKZNG08-2022-MAY

REGION: ALL

Application Number: APP0140408

Applicant: TJ NKOSI ID NO. 8111075209087 Association: NOT AVAILABLE

Existing Licence Holder: NOT APPLICABLE ID NO. NOT APPLICABLE 5)

Type of application: NEW OPERATING LICENCE

Vehicle Type: BUS

3)

11) Region: AMAJUBA

Gazette Number: LGKZNG08-2022-MAY 2)

Applicant Address: P.O BOX 50284 OSIZWENI 4)

Existing Licence Holder Address: NOT APPLICABLE 6)

Operating Licence Number: NOTAVAILABLE 8)

1 X 36+ (SEATED) + 0 (STANDING) 10)

KZPRERC2867786 - FROM 26 HOUTKAPPER STREET ANIARY HILL, NEWCASTLE TO PRE ARRANGED PICK UP POINTS WITHIN THE PROVINCE OF KWAZULU NATAL AND RETURN. 12.1



LGKZNG08-2022-MAY

REGION: ALL

Application Number: APP0140415

3) Applicant: NA BALENI ID NO. 6111040180084

Association: KOKSTAD TAXI OWNERS ASSOCIATION

Existing Licence Holder: NOT APPLICABLE 5)

ID NO. NOT APPLICABLE

Type of application: NEW OPERATING LICENCE

Vehicle Type: MINIBUS

Region: HARRY GWALA 11)

Gazette Number: LGKZNG08-2022-MAY 2)

Applicant Address: 4)

NO 124 STRACHEN STREET KOKSTAD

Existing Licence Holder Address: 6) NOT APPLICABLE

8) Operating Licence Number: NOTAVAILABLE

10) 1 X 14 (SEATED) + 0 (STANDING)

21009Z21004R10052948 - KOKSTAD TO DURBAN
FROM DOWER STREET (KOKSTAD TAXI RANK) ALONG MAIN STREET, JOIN GROOM STREET, AND JOIN HOPE STREET, JOIN 60 DROP AND PASS
UMZIMKULU, IXOPO, RICHMOND AND THORNVILLE JOIN UMLAAS ROAD TO N3 TO GREY/BROAD STREET TO SMITH STREET TO M4 TO BROOK STREET 12.1 INTO BEREA TAXI RANK IN DURBAN. ON RETURN FROM BEREA TAXI RANK TO THEATRE LANE, JOIN WEST STREET INTO RUSSEL STREET INTO IN AND USE THE FORWARD ROUTE TO KOKSTAD IN REVERSE.

12.2

22024F11008Z10052951 - KOKSTAD TO JOHANNESBURG

22024E11008210132991 - NOKSTAD TO 30 PANNESBURG
FROM DOWER STREET (KOKSTAD TAXI RANK) JOIN MAIN STREET, GROOM STREET, HOPE STREET,
R56 TO UMZIMKULU, IXOPO, RICHMOND JOIN R617 JOIN ALEXANDRA ROAD TO COMMERCIAL ROAD IN PIETERMARITZBURG, JOIN N3 DROP AND PASS
HOWICK, MOOI RIVER, HARRISMITH, WARDEN, VILLERS, HIELDELBERG, BOKSBURG, SPRUIT AND ALBERTON STREET JOIN N2 TO RISSIK STREET TO BREE STREET TO WANDERERS STREET TO PARK STATION TAXI RANK. ON RETURN JOIN WOLMARANS STREET TO 1/2 HIGHWAY AND JOIN NO AND USE THE SAME ROUTE TO KOKSTAD IN REVERSE.

12.3 22024E11008Z10052953 - KOKSTAD TO JOHANNESBURG 22024E-110082/033 - KOKSTAD TO JOHANNESBURG
FROM DOWER STREET (KOKSTAD TAXI RANK) INTO MAIN STREET JOIN R394 TO FRANKLIN, TO SWARTBERG, DROP AND PASS UNDERBURG, BULWER,
BOSTON, MPOPHOMENI, JOIN N3 AT HOWICK THEN DROP AND PASS MOOIRIVER, ESTCOURT, JOIN M1 TO LADYSMITH THROUGH MAIN STREET
REJOIN THE N11 THEN DROP AND PASS LADYSMITH, DANHAUSER, NEWCASTLE, VOLKRUST, JOIN R23 TO STANDERTON ALONG R23/ R546/R547/R50
AND ALONG R546 DROP AND PASS EMBALENHLE SECUNDA TO LEANDRA, JOIN M7 DROP AND PASS DEVON, SPRINGS, BRAKPAN, GERMISTON TO M2
TO RISSIK STREET TO BREE STREET TO WANDERERS STREET TO PARK STATION TAXI RANK IN JOHANNESBURG AND ON RETURN JOIN WOLMARANS

22024E1205GJ10052950 - KOKSTAD TO JOHANNESBURG 22024E120953-JU002290 - KOKSTAD TO JUCHANNESBURG
FROM DOWER STREET (KOKSTAD TAXI RANK) INTO MAIN STREET, JOIN R94 VIA FRANKLIN, SWARTBERG AND JOIN R617 TO UNDERBERG, BULWER,
BOSTON, MPOPHOMENI, JOIN N3 AT HOWICK DROP AND PASS MOOI RIVER, HARRISMITH, WARDEN, VILLERS, HEILDBERG, BOKSBURG, SPRUIT,
ALBERTON, JOIN M2 TO RISSIK STREET, INTO DE VILLERS STREET TO JOHANNESBURG TAXI RANK AT PARK STATION IN GAUTENG, AND ON RETURN
JOIN WOLMARANS STREET TO M2 HIGHWAY TO N3 AND USE SAME ROUTE TO KOKSTAD IN REVERSE.

12.5 22024E1205GJ10127435 - KOKSTAD TO CARLTONVILLE

> FROM DOWER STREET, MAIN STREET JOIN R394 TO FRANKLIN TO SWARTBERG, DROP OFF PASSENGERS AND PASS UNDERBERG, BULWER,BOSTON,MPHOPHOMENI,JOIN N3 AT HOWICK DROP OFF PASSENGERS AND PASS MOOI RIVER,ESTCOURT,PASS
> DEVON,SPRINGS,BRAKPAN,GERMISTON TO M2 TO RISSIK STREET TO BREE STREET TO WANDERERS STREET TO PARK STATION TAXI RANK IN JOHANNESBURG TO KRUGERSDORP TO WESTONORIA, BEKKERSDALE TO CARLTONVILLE TAXI RANK AND BACK THE SAME ROUTE TO JOHANNESBURG AND JOIN WOLMARANS STREET TO M2 HIGHWAY TO N3 AND N3 AND SAME ROUTE TO KOKSTAD.

12.6 22024E21009Z00052941 - KOKSTAD TO LUSIKISIKI

FROM KOKSTAD TAXI RANK IN DOWER STREET JOIN MAIN STREET, JOIN HOPE STREET REJOIN F66 TO N2 DROP AND PASS PAKADE F61 TO FLAGSTAFF TAXI RANK IN MAIN STREET PASS F61 TO LUSIKISIKI TAXI RANK F61 TO PORT ST JOHNS AND ON RETURN SAME ROUTE TO KOKSTAD IN REVERSE

12.7 22024E2100H310052944 - KOKSTAD TO PIETERMARITZBURG

> FROM DOWER STREET (KOKSTAD TAXI RANK) JOIN MAIN STREET, GROOM STREET JOIN HOPE STREET REJOIN R56 DROP AND PASS UMZIMKULU, IXOPO, RICHMOND, THORNVILLE, JOIN ALEXANDRA STREET / ROAD TO FRENCH ROAD TO EDENDALE ROAD/R103/M70 TO STATION ROAD TAXI RANK IN PIETERMARITZBURG AND ON RETURN SAME ROUTE TO KOKSTAD IN REVERSE

STREET TO M2 HIGHWAY TO N3 AND VIA THE SAME ROUTE TO KOKSTAD IN REVERSE

22024E2100H310052945 - KOKSTAD TO PIETERMARITZBURG

FROM DOWER STREET (KOKSTAD TAXI RANK) ALONG MAIN STREET JOIN R994 DROP AND PASS R617 FRANKLIN TO SWARTBERG JOIN R617 DROP AND PASS UNDERBERG R617 BULWER AND BOSTON JOIN M70/ EDENDALE ROAD TO STATION ROAD TO TAXI RANK IN PIETERMARITZBURG AND ON

RETURN SAME ROUTE TO KOKSTAD

12.9

22024E22019O10052934 - 1.KOKSTAD TO UMTATA FROM DOWER STREET (KOKSTAD TAXI RANK), JOIN MAIN STREET, TURN TO GROOM STREET JOIN HOPE STREET, REJOIN 186 TO N2 DROP AND PASS PAKADE STATION № TURN OFF TO NTSIZWE ROAD IN MOUNT AYLIFF TAXI RANK, JOIN 186 TO MOUNT FRERE TAXI RANK AT MAIN ROAD, № TO QUMBU, N2 TO TSOLO N2 UMTATA THROUGH MADERIA STREET TO YOLK STREET TO MAIN RANK IN UMTATA AND RETURN ALONG THE SAME ROUTE

22024E22019O10052935 - KOKSTAD TO MATATIELE FROM DOWER STREET (KOKSTAD TAXI RANK) JOIN MAIN STREET, JOIN BARKER STREET, JOIN HOPE STREET TURN TO 186 DROP AND PASS CEDARVILLE R56 TO MAIN STREET TAXI RANK IN MATATIELE AND ON RETURN ALONG THE SAME ROUTE TO KOKSTAD IN REVERSE

22024E22024E00052943 - KOKSTAD TO TABANKULU 12.11

PROM KOKSTAD TAXI RANK DOWER STREET JOIN MAIN STREET, TURN TO GROOM STREET JOIN HOPE STREET 166 REJOIN R56 TO N2 DROP AND PASS PAKADE STATION TURN OFF TO NTSIZWA STREET DROP AT TAXI RANK JOIN 166 TURN OFF PUTHI TO TABANKULU TAXI RANK AT MAIN STREET AND ON RETURN SAME ROUTE TO KOKSTAD IN REVERSE.

22024E22024E00052947 - 9.KOKSTAD TO MOUNT AYLIFF 12.12

FROM DOWER STREET (KOKSTAD TAXI RANK) ALONG MAIN STREET, JOIN GROOM STREET, AND JOIN HOPE STREET, JOIN **8**6, INTO N2 (DROP OF PASSENGERS), PASS PAKADE STATION INTO NTSIZWA ROAD, INTO MOUNT AYLIFF TAXI RANK AND RETURN SAME ROUTE TO KOKSTAD.

12.13 22024E22024E00052949 - 11.FROM KOKSTAD TO OTHER PROVINCES: FREESTATE, GAUTENG, CAPE, ETC

FROM DOWER STREET (KOKSTAD TAXI RANK) REJOIN MAIN STREET, JOIN HOPE STREET, REJOIN \$6 TO UMZIMKULU DROP AND PASS IXOPO, RICHMOND, THORNVILLE JOIN ALEXANDRA ROAD TO COMMERCIAL ROAD IN PIETERMARITZBURG, JOIN N3 DROP AND PASS HOWICK, HARRISMITH, WARDEN TO R103 TO R546 VREDE, PERDEKOP TO STANDERTON THROUGH R50/R546/R547/R25 AND ALONG R547 TO EMBALENHLE TAXI RANK IN MPUMALANGA AND ON RETURN BY THE SAME ROUTE TO KOKSTAD.



LGKZNG08-2022-MAY REGION: ALL

12.14	22024E22024E00052955 - KOKSTAD TO GCADINJA FROM DOWER STREET TAXI RANK INTO MURRAY STREET, INTO MAKAE ROAD, INTO STEMERE STREET, INTO MATHE STREET, INTO MASINYANE ROAD INTO MOYANA ROAD, INTO JULY ROAD, INTO SIWELA LANE, INTO NKOYNA ROAD, INTO GCADINJA ROAD AND RETURN.			
12.15	22024E22024E00052956 - KOKSTAD TO FRANKLIN FROM (KOKSTAD TAXI RANK) DOWER STREET ALONG MAIN STREET, HOPE STREET, JOIN 186 TO PAKADE STATION, JOIN 161 TO FORT DONALD AND RETURN ALONG THE SAME ROUTE TO KOKSTAD. FROM KOKSTAD TAXI RANK DOWER STREET, JOIN MAIN STREET, JOIN 1894 TO FRANKLIN 1617 AND BACK ON THE SAME ROUTE TO KOKSTAD.			
12.16	22024E22024E00052957 - KOKSTAD TO GOGELA FROM KOKSTAD TAXI RANK DOWER STREET JOIN MAIN STREET JOIN R56 PASS THE MAXIMUM PRISION TO GOGELA TAXI RANK AND ON RETURN SAME ROUTE TO KOKSTAD.			
	FROM KOKSTAD TAXI RANK DOWER STREET JOIN MAIN STREET TO HOPE STREET TO 756 TO PAKKIES TAXI RANK AND ON RETURN SAME ROUTE TO KOKSTAD.KOKSTAD - NTSIKENI.			
	FROM KOKSTAD TAXI RANK DOWER STREET JOIN HOPE STREET TO F66 TO NTSIKENI TAXI RANK AND RETURN ALONG THE SAME ROUTE TO KOKSTAD.			
12.17	22024E22024E00052958 - KOKSTAD TO PAKKIES FROM KOKSTAD TAXI RANK DOWER STREET JOIN MAIN STREET TO HOPE STREET TO 166 TO PAKKIES TAXI RANK AND ON RETURN SAME ROUTE TO KOKSTAD.			
12.18	18 22024E22024E00052960 - KOKSTAD TO NTSIKENI.			
	FROM KOKSTAD TAXI RANK DOWER STREET JOIN HOPE STREET TO R66 TO NTSIKENI TAXI RANK RETURN ALONG THE SAME ROUTE TO KOKSTAD.			
12.19	22024E22024E00052962 - KOKSTAD TO UMZIMKULU FROM DOWER STREET (KOKSTAD TAXI RANK)MAIN STREET,GROOM STREET HOPE STREET JOIN 766 TO UMZIMKULU TAXI RANK AND BACK SAME ROUTE TO KOKSTAD.			
12.20	22024E22024E00127316 - KOKSTAD TO MOUNT FLETCHER FROM DOWER STREET, MAIN STREET, JOIN BARKER STREET, JOIN HOPE STREET, TURN TO 186, DROP OFF PASSWNGERS AND PASS CERDAVILLE 166 TO MAIN STREET, DROP OFF PASSENGERS AND PASS STATION ROAD IN MATATIELE, JOIN MAIN STREET TO 56 TO MAIN STREET IN MOUNT FLETCHER AND BACK SAME ROUTE TO KOKSTAD.			
12.21	22024E22024E00127317 - KOKSTAD TO CEDARVILLE FROM DOWER STREET, JOIN MAIN STREET, JOIN BARKER STREET, JOIN HOPE STREET, TURN TO R6 TO CEDARVILLE R56 TO MAIN STREET TAXI AND BACK SAME ROUTE TO KOKSTAD.			
12.22	22024E22024E00127322 - KOKSTAD TO MT FRERE FROM DOWER STREET, MAIN STREET, TURN TO GROOM STREET, JOIN HOPE STREET.REJOIN 186 TO N2, DROP PASSENGERS AND PASS PAKADE STATION N2 TO MT AYLIFF, JOIN 166 TO MT FRERE TAXI RANK AND BACK SAME ROUTE TO KOKSTAD.			
12.23	22024E22024E00127427 - KOKSTAD TO SWARTBERG FROM DOWER STREET, MAIN STREET, JOIN 7894, DROP OFF PASSENGERS AND PASS 7617, DROP OFF PASSENGERS AND PASS FRANKLIN TO SWARTBERG TAXI RANK AND BACK SAME ROUTE TO KOKSTAD.			
12.24	22024E22024E00127428 - KOKSTAD TO TIGER HOEK FROM DOWER STREET, MAIN STREET JOIN GROOM STREET, JOIN HOPE STREET TO 166 TURN LEFT TO SINGISI ROAD, DROP OFF PASSENGERS AND PASS NGWINJINI TO TIGERHOEK TAXI RANK AND BACK SAME ROUTE TO KOKSTAD.			
12.25	22024E22024E00127431 - KOKSTAD TO NGWINJINI FROM DOWER STREET, MAIN STREET, REJOIN HOPE STREET TO 166, TURN LEFT TO SINGISI ROAD TO NGWINJINI TAXI RANK AND BACK SAME ROUTE TO KOKSTAD.			
12.26	22024E22026D10127323 - 26. KOKSTAD TO HARDING			
	FROM DOWER STREET, MAIN STREET, TURN TO GROOM STREET, JOIN HOPE STREET, REJOIN 896 PASS STAFFORD'S POST, JOIN № TO HARDING RANK IN MAIN STREET AND ON RETURN SAME ROUTE TO KOKSTAD.			
12.27	22024E22065P10052946 - 8.KOKSTAD TO HAMMERSDALE.			
	FROM DOWER STREET (KOKSTAD TAXI RANK) ALONG MAIN STREET JOIN GROOM STREET AND JOIN HOPE STREET REJOIN R56 TO UMZIMKULU DROP AND PASS IXOPO, RICHMOND, THORNVILLE, JOIN UMLAAS ROAD TO N3 JOIN R103 TO NTSIMBINI ROAD TO GEORGEDALE/ OLD MAIN ROAD MEYIWA ROAD TO MCOYI RANK IN MPUMALANGA IN HAMMARSDALE AND ON RETURN SAME ROUTE TO KOKSTAD.			
12.28	22024E22067A10127324 - KOKSTAD TO PORT SHEPSTONE FROM DOWER STREET, MAIN STREET, TURN TO GROOM STREET, JOIN HOPE STREET, REJOIN 186, PASS STAFFORD'S POST, JOIN 12, DROP OFF PASSENGERS AND PASS HARDING, PASS IZINGOLWENI TO MARBURG TO POST SHEPSTONE AND BACK SAME ROUTE TO KOKSTAD.			
12.29	22024E31001F10052940 - 3.KOKSTAD TO BIZANA FROM DOWER STREET (KOKSTAD TAXI RANK) JOIN MAIN STREET, TURN TO GROOM STREET, JOIN HOPE STREET, REJOIN \$6 TO N2 DROP AND PASS R61 PAKADE STATION TURN MAGUSHENI \$61 TO BIZANA TAXI RANK IN MAIN STREET AND ON RETURN SAME ROUTE TO KOKSTAD.			
12.30	22024E3203JI10127314 - KOKSTAD TO FLAGSTAFF FROM DOWER STREET, MAIN STREET,TO GROOM STREET JOIN HOPE STREET, REJOIN 766 TO N2, DROP OFF PASSENGERS AND PASS 761 PAKADE STATION JOIN 761, PASS MAGUSHENI TO FLAGSTAFF TAXI RANK AND BACK SAME ROUTE TO KOKSTAD.			
12.31	22024E7204W610052954 - KOKSTAD TO WELKOM FROM DOWER STREET (KOKSTAD TAXI RANK) INTO MAIN STREET JOIN R394 DROP AND PASS FRANKLIN TO SWARTBURG, JOIN R317 VIA UNDERBURG, BULWER, BISTON, MPOPHOMENI JOIN N3 AT HOWICK DROP AND MOOI RIVER, ESTCOURT TO HARRISMITH JOIN N5 DROP AND PASS BETHLEHEM, SENEKAL TO R70 DROP AND PASS VENTERSBURG HENNEMMAN TO THABONG MOTHUSI TAXI RANK IN WELKOM IN THE FREE STATE PROVINCE AND ON RETURN USE THE SAME ROUTE TO KOKSTAD IN REVERSE.			
12.32	2206WA2206WA00053271 - THEMBENI TO ISITHEBE FROM THEMBENI TAXI RANK PICK UP PASSENGERS AND PROCEED TO GRAVEL ROAD PICKING UP AND DROPPING PASSENGERS AT NGUBANDE, NSIMBINI, TSHENI, SINETHEMBA, MAPHATHA STORE, EZIHLABATHINI, MBOKAZI AND EPOSINI, TURN LEFT INTO NEMBE ROAD AND KWA-MANQELE AND FOLLOW THE SAME AS ON ROUTE NO.3, DROP-OFF PASSENGERS AT ISITHEBE DIRECT AND RETURN, ALTERNATIVELY, PICK UP PASSENGERS AT NSIMBINI, NGUBANDE, CORNER HOUSE, THEMBENI, MAGWAZA AND TURN RIGHT TO NDULINDE GRAVEL ROAD AND RIGHT ON MAIN ROAD 1459 DROP- OFF AND PICK-UP PASSENGERS AT ISITHEBE DIRECT AND RETURN			
12.33	KZPRERC2770668 - KOKSTAD TO EXTENSION 7 FROM KOKSTAD TAXI RANK IN DOWER STREET, TURN LEFT INTO MAIN STREET, LEFT INTO BARKER STREET, TURN RIGHT INTO HOPE STREET, TURN LEFT INTO WYLDE ROAD INTO ELLIOT STREET TO THE HOSPITAL, TURN LEFT TO 766 TOWARDS BONGWENI CMAX PRISON, BACK IN TO 7656 TURN LEFT INTO ELLIOT STREET JOIN STRACHAN STREET, THEN TURN LEFT TO JOIN HOPE STREET, TURN LEFT TO EXTENSION AND JOIN MT CURRIE DRIVE AND RETURN TO KOKSTAD TAXI RANK.			



LGKZNG08-2022-MAY REGION: ALL

12.34	KZPRERC2770717 - KOKSTAD TO SHAYAMOYA FROM KOKSTAD TAXI RANK IN DOWER STREET, TURN LEFT INTO MAIN STREET TURN LEFT TO BARKER STREET, JOIN HOPE STREET, TURN LEFT INTO AVENUE STREET TURN LEFT TO MURRAY STREET INTO MT CURRIE ROAD TURN LEFT TO NKOSI ALBERT LUTHULI ROAD JOIN JOE SLOVO, TURN RIGHT TO ROBERT SOBUKWE ROAD TURN RIGHT TO SOLOMON MAHLANGU ROAD TURN LEFT TO STEVE BIKO ROAD, TURN RIGHT TO CHRIS HANI JOIN THABO MBEKI ROAD, TURN RIGHT JOIN CHRIS HANI STREET AND TURN LEFT JOIN 16017, JOIN HOPE STREET BACK TO KOKSTAD TAXI RANK.
12.35	KZPRERC2770766 - KOKSTAD TO KRANSDRAAI FROM KOKSTAD TAXI RANK IN DOWER STREET, MAIN STREET, JOIN HOPE STREET, 1617 PROCEED AND TURN RIGHT INTO D609, TURN LEFT INTO D631, TURN RIGHT INTO D644 (KRANSDRAAI) AND RETURN TO KOKSTAD TAXI RANK.
12.36	KZPRERC2770815 - KOKSTAD TO WYNSBURG FROM KOKSTAD TAXI RANK IN DOWER STREET, MAIN STREET, JOIN HOPE STREET, 17 PROCEED AND TURN RIGHT TO D609 TURN RIGHT INTO D662 TO WYNSBURG AND RETURN TO KOKSTAD TAXI RANK.
12.37	KZPRERC2770864 - KOKSTAD TO MAKHOBA FROM KOKSTAD TAXI RANK IN DOWER STREET, MAIN STREET JOIN HOPE STREET, R617 PROCEED AND TURN LEFT INTO P604 TO MAKHOBA AND RETURN TO KOKSTAD TAXI RANK.
12.38	KZPRERC2770913 - KOKSTAD TO MARAISKOP FROM KOKSTAD TAXI RANK IN DOWER STREET, MAIN STREET JOIN HOPE STREET, R617 PROCEED AND TURN LEFT INTO P604 TO MARIASKOP AND RETURN TO KOKSTAD TAXI RANK.
12.39	KZPRERC2770962 - KOKSTAD TO HORSE-SHOE LOCATION FROM DOWER TAXI RANK, TURN RIGHT INTO NQUBELA ROAD AND PROCEED TO HORSE-SHOE TAXI RANK AND RETURN.



LGKZNG08-2022-MAY

REGION: ALL

Application Number: APP0139248

Applicant: WB BIYELA 3) ID NO. 7505105845086
Association: NOT AVAILABLE

Existing Licence Holder: NOT APPLICABLE 5)

ID NO. NOT APPLICABLE

Type of application: NEW OPERATING LICENCE

Vehicle Type: OTHER

Region: KING CETSHWAYO 11)

2) Gazette Number: LGKZNG08-2022-MAY

4) **Applicant Address:** MAHLABATHINI

Existing Licence Holder Address: NOT APPLICABLE 6)

8) Operating Licence Number: NOTAVAILABLE

1 X 0 (SEATED) 10)

KZPRERC2868080 - SCHOLARS AND THEIR PERSONAL EFFECTS:
BIYELA HOME, MABUYENI RESERVE AREA TO GOBANDLOVU PRIMARY SCHOOL.
STARTING POINT BIYELA HOME, MABUYENI RESERVE AREA TURN RIGHT TO JOIN THE ROAD 1887, PASS THE TRADITIONAL COUNCIL COURT AND PROCEED TO HUNGWANE HOME, MABUYENI RESERVE AREA TURN RIGHT TO JOIN THE ROAD 1887, PASS THE TRADITIONAL COUNCIL COURT AND PROCEED TO HUNGWANE HOME, AND PICK-UP2 CHILDREN, PROCEED TO NGWENYA HOME AND PICK-UP1 CHILD FROM THERE PROCEED STRAIGHT AT THE MAIN BUS STOP TURN LEFT ONTO UNNAMED ROAD, PROCEED TO MZELEMU HOME AND PICK-UP1 CHILD AT MLONDO HOME CONTINUE STRAIGHT, TURN LEFT BACK ONTO 1887 ROAD, PROCEED STRAIGHT AND MAKE A U-TURN TO PICK-UP1 CHILD AT MLONDO HOME CONTINUE STRAIGHT AND TURN LEFT ONTO UNNAMED ROAD, THEN LEFT AGAIN STILL ON UNNAMED ROAD, PROCEED TO BIYELA HOME AND PICK-UP3 CHILDREN, THEN PROCEED STRAIGHT TO DUZE HOME AND PICK-UP2 CHILDREN, CONTINUE STRAIGHT AND TURN LEFT ONTO UNNAMED ROAD, PROCEED TO MHLONGO HOME AND PICK-UP3 CHILDREN, FROM THERE TURN LEFT, THEN RIGHT AGAIN ONTO UNNAMED ROAD CONTINUE STRAIGHT AND TURN LEFT ONTO B87 ROAD, PROCEED STRAIGHT AND TURN LEFT ONTO THOKOZANI STREET THEN TURN LEFT ONTO MKHANYAKUDE STREET, TURN RIGHT ON UMKHANYAKUDE STREET THEN TURN LEFT ONTO BUKHWEBE STREET, CONTINUE THEN STOP AT1397 BUKHWEBE STREET, KHULA SENIOR SECONDARY SCHOOL AND DROP OFF6 CHILDREN FROM THERE TURN RIGHT ONTO UMKHANYAKUDE STREET, TURN LEFT ONTO MKHANYAKUDE STREET, TURN RIGHT ONTO UNNAMED ROAD, PROCEED TO GOBANDLOVU PRIMARY SCHOOL AND DROP OFF10 CHILDREN.

I THEN GO HOME TO PARK THE VEHICLE, THEN USING THE SAME ROUTE TO DROP THEM OFF AT THEIR HOMES. 12.1



LGKZNG08-2022-MAY

REGION: ALL

Application Number: APP0140418 1)

Applicant: CHIPPAS BUS SERVICE CC 3) ID NO. 2000/072998/23 Association: NOT AVAILABLE

5)

Existing Licence Holder: G H DESAI T/A $\,$ CHIPPAS BUS SERVICE ID NO. 5601145073086

DANHAUSER

Applicant Address:

3080

Existing Licence Holder Address: P.O BOX 91 6)

DANHAUSER

3080

2)

4)

8) Operating Licence Number: LGKZN0301000499

Gazette Number: LGKZNG08-2022-MAY

10) 1 X 60 (SEATED) + 0 (STANDING)

Type of application: NORMAL TRANSFER 7)

Vehicle Type: BUS 9) Region: UTHUKELA

11)

12.1 KZPRERC2753616 - VARIOUS BUS ROUTES - CHIPPAS BUS SERVICE

ROUTE NO. 1:

POLITE DESCRIPTION

CIRCLE ROUTE DANNHAUSER TO DANNHAUSER VIA MOY FARM

PASSENGERS AND THEIR PERSONAL EFFECTS: (EXCLUDING LIVESTOCK)

FROM DANNHAUSER TO MOY FARM COMMENCING AT THE DANNHAUSER BUS RANK AND THEN PROCEEDING ALONG WEST STREET TO WHERE IT MEETS PROVINCIAL ROAD 35/1 THEN TURN RIGHT AND PROCEED ALONG THAT ROAD TO WHERE PROVINCIAL ROAD NO38 BRANCHES OFF IT THEN TURN LEFT ALONG PROVINCIAL ROAD NO.38 AND PROCEED ALONG THAT ROAD PAST CAMBRIAN STOP AT THE INTERSECTION OF PROVINCIAL ROAD TURN LEFT ALONG PROVINCIAL ROAD NO 38 AND PROCEED ALONG THAT ROAD PAST CAMBRIAN STOP AT THE INTERSECTION OF PROVINCIAL ROAD D.280 TO WHERE IT BECOMES KWA-ZULU GOVT. ROD ZM228 THEN ALONG THAT ROAD PAST HILLTOP STOP ON THE FARM HILLTOP AND MDAKANE STOP (ZAMOKWAKE STORE) THE FARM ANNIE AND KILKEEL STOP ON THE FARM KILKEEL TO THE FARM THIRST (EMFUNDWENI GATE STOP) THEN TURN RIGHT ONTO THE FARM THIRST AND PROCEED ALONG AN UNDESIGNATED ROAD THROUGH THE FARM THIRST ONTO THE FARM MOY THEN PROCEED STILL ON THE UNDESIGNATED ROAD THROUGH THAT FARM BACK ONTO THE FARM ALLEEN STORE THEN THROUGH THAT FARM BACK ONTO THE FARM ALLEEN STORE THEN THROUGH THAT FARM BACK ONTO THE FARM ALLEEN TORE THEN THEN THEN THE FARM WITH THE FARM ANNIE TO KWA-ZULU GOVT ROAD ZM228 AT ZAMOKWAKE STORE, (MDAKANE STOP) THEN TURN LEFT ALONG THE ROAD AND RETURN TO DANNHAUSER BUS RANK BY WAY OF ROAD ZM228, PROVINCIAL ROAD NO.38, PROVINCIAL ROAD 35/1 AND WEST STREET STOPPING AT THE STORE DESIGNED AND THE FORMAN AND RESTORED AND THE FORMAN AND RESTORED. THE STOPS REFLECTED ON THE FORWARD JOURNEY

ROUTE NO. 2:

DANNHAUSER TO NEWCASTLE

DANNHAUSER TO NEWCASTLE
PASSENGERS AND THEIR PERSONAL EFFECTS (EXCLUDING LIVESTOCK) FROM DANNHAUSER BUS RANK, MAGISTERIAL DISTRICT OF DANNHAUSER,
PROCEED ALONG WEST STREET, TURN RIGHT ALONG ROAD35, LEFT ALONG ROAD 38 INTO AND ALONG ZM. 228, TURN RIGHT ALONG UNNAMED /
UNNUMBERED ROAD TO NEW EKUTHULENI SQUATTER CAMP, RETURN TO AND TURN RIGHT ALONG ZM. 228, TURN CITION WITH ZM. 226 TURN RIGHT
ALONG UNNUMBERED/UNNAMED ROADS TO JUNCTION WITH ROAD 483, TURN LEFT ALONG ROAD 483, RIGHT ALONG ZM. 227, LEFT INTO AN
UNNUMBERED ROAD FORMING THE SOUTHERN BOUNDARY OF MADADENI, RIGHT INTO AN UNNUMBERED ROAD TO THE MADADENI HOSPITAL,
RETURN ALONG THIS ROAD AND TURN RIGHT ALONG THE AFORESAID BOUNDARY ROAD PASSING THE MADADENI COURT HOUSE, TURN RIGHT
ALONG ROAD 483, TURN AT KEYS STORE, TURN RIGHT INTO ALBERT WESSELS DRIVE THROUGH THE NEWCASTLE INDUSTRIAL AREA AND ACROSS
ROAD 410 TURN RIGHT ALONG FARADAY STREET, RIGHT INTO HARDWICK STREET, LEFT INTO MURCHISON STREET, RIGHT INTO VOORTREKKER
STREET, RIGHT INTO TERMINUS STREET TO THE NEWCASTLE BUS TERMINUS AND RETURN ALONG THE SAME ROUTE.

ALTERNATIVELY:

FOLLOW THE AFORESAID ROUTE SAVE THAT AFTER PASSING MADADENI COURT HOUSE TURN TIGHT INTO ROAD\$83, RIGHT INTO ROAD 410 AND LEET INTO ALBERT WESSELS DRIVE CONTINUING AS AFORESAID AND RETURNING ALONG THE SAME ROLLTE

AND ALTERNATIVELY: FOLLOW ROUTE PRESCRIBED BY RELEVANT LOCAL AUTHORITIES.

ROUTE NO. 3:

DANNHAUSER TO NEWCASTLE: VIA MDAKAE

FROM DANNHAUSER BUS RANK (MAGISTERIAL DISTRICT OF DANNHAUSER) PROCEED ALONG WEST STREET, TURN RIGHT ALONG ROAD35, LEFT ALONG ROAD 38 INTO AND ALONG ZM228, TURN LEFT ALONG ZM226, TURN RIGHT ALONG ZD.1339 TO EMBABANE SCHOOL, RETURN ALONG ZD.1339 AND TURN LEFT ALONG ZM226 TURN LEFT ALONG ZM228 LEFT ALONG ROAD 483, RIGHT ALONG ZM227, LEFT INTO AN UNNUMBERED ROAD FORMING THE SOUTHERN BOUNDARY OF MADADENI RIGHT INTO AN UNNUMBERED ROAD TO MADADENI ALONG THIS ROAD AND TURN RIGHT ALONG THE AFORESAID BOUNDARY ROAD PASSING THE MADEDENI COURT HOUSE, TURN RIGHT ALONG ROAD483, TURN AT KEY STORES, TURN RIGHT INTO ALBERT WESSELS DRIVE THROUGH THE NEWCASTLE INDUSTRIAL AREA AND ACROSS ROAD410, TURN RIGHT ALONG FARADAY STREET, RIGHT INTO HARDWICK STREET, LEFT INTO MURCHISON STREET, RIGHT INTO VOORTREKKER STREET, RIGHT INTO TERMINUS STREET TO THE NEWCASTLE BUS TERMINUS AND RETURN ALONG THE SAME ROUTE.

FOLLOW THE AFORESAID ROUTE SAVE THAT AFTER PASSING MADADENI COURT HOUSE, TURN RIGHT INTO ROAD483, RIGHT INTO ROAD 410 AND LEFT INTO ALBERT WESSELS DRIVE CONTINUING AS AFORESAID AND RETURNING ALONG THE SAME ROUTE.

ALTERNATIVELY: FOLLOW ROUTE PRESCRIBED BY RELEVANT LOCAL AUTHORITIES

FROM OSIZWENI TOWNSHIP (MAGISTERIAL DISTRICT OF NEWCASTLE) VIA MADADENI TOWNSHIP TO SOWETO TOWNSHIP (MAGISTERIAL DISTRICT OF JOHANNESBURG) AND RETURN.

ROUTE DESCRIPTION:

ROUTE DESCRIPTION:
FROM OSIZWENI TOWNSHIP (MAGISTERIAL DISTRICT OF NEWCASTLE) ALONG UNNUMBERED ROAD TO ROAD483, TURN LEFT ALONG ROAD483,
TURN LEFT ALONG ZM227 INTO MADADENI VIA SECTIONS 1:2:3:4:5 & 6 AND RETURN TO ROAD483, TURN RIGHT ALONG ROAD483 TURN RIGHT ALONG
ROAD410, LEFT INTO ALBERT WESSELS DRIVE, RIGHT INTO FARADAY STREET RIGHT INTO HARWICK STREET, LEFT INTO MURCHISON STREET, RIGHT
INTO VOORTREKKER STREET, RIGHT INTO TERMINUS STREET TO NEWCASTLE BUS TERMINUS, RETURN ALONG TERMINUS STREET TURN LEFT INTO
VOORTREKKER STREET, LEFT INTO MURCHISON STREET, LEFT INTO HARDWICK STREET, RIGHT INTO VOLKSRUST ROAD INTO AND ALONG 23 INTO
AND ALONG N3 (DENVER HOSTEL) LEFT ALONG N17 (JEPPE STREET) LEFT ALONG N13 (KLEIN STREET) RIGHT ALONG N11 (PLAIN STREET) TO
ACCESS ROAD INTO SOWETO TO AUTHORISED BUS RANK AND RETURN ALONG THE SAME ROUTE.

ALTERNATIVELY FOLLOW ROUTE PRESCRIBED BY RELEVANT LOCAL AUTHORITIES



GAZETTE LGKZNG08-2022-MAY **REGION: ALL**

RESTRICTION:
SUBJECT TO THE CONDITION THAT THIS TRANSPORTATION MAY BE CONDUCTED ONLY BY MEANS OF A SINGLE DECKER CAPACITY OF PASSENGERS

ROUTE NO.5
MAIL BAGS FROM DANHAUSER POST OFFICE TO DANHAUSER AND FROM DURNACOL POST OFFICE AND FROM DURNACOL POST OFFICE TO DANHAUSER.

PERSONS AND THEIR PERSONAL EFFECTS (EXCLUDING LIVESTOCK) ON ALL TRIPS BETWEEN DANNHAUSER AND DNC3 AND DNC 5: EXTRA TRIPS IF AND WHEN NECESSARY.

FROM DANNHAUSER OR DNC NO.3, DURNACOL AND RETURN (MAGISTERIAL DISTRICT OF DANNHAUSER)

FROM DANNHAUSER TO DNC NO.5 DURNACOL (MAGISTERIAL DISTRICT OF DANNHAUSER) AND RETURN.

FROM DANNHAUSER ONTO ROAD P204 TO JUNCTION ROAD N3, THEN TURN LEFT ONTO ROAD N.3 TO JUNCTION DNC NO.5, DURNACOL HOSTEL AND THEN TURN LEFT FORM N.3 TO DNC NO.5 DURNACOL HOSTEL AND RETURN VIA THE SAME ROUTE TO DANNHAUSER.

FROM DANNHAUSER TO DURNACOL NO.3 AND DURNACOL NO.5 AND RETURN (MAGISTERIAL DISTRICT OF DANNHAUSER) DEPART DANNHAUSER BUS FROM DANNHAUSER I DURNACUL NO.3 AND DURNACUL NO.5 AND RETURN (MAGISTERIAL DISTRICT OF DANNHAUSER) DEPART DANNHAUSER BUS RANK SITUATED IN WEST STREET, DANNHAUSER, MAGISTERIAL DISTRICT OF DANNHAUSER AND PROCEED TO THE INTERSECTION OF WEST STREET AND ROAD 204 TURN LEFT AND PROCEED ALONG ROAD 204 VIA DANNHAUSER TOWN TO THE INTERSECTION OF ROAD 204 AND ROAD 206 WHERE AN UNMARKED DIRT ROAD GOES OFF TO THE LEFT TOWARDS DURNACOL NO.2 TURN LEFT ASND PROCEED ALONG THE UNNUMBERED ROAD VIA DURNACOL NO.2 TO DURNACOL NO.3 TERMINUS ON THE FARM B OF CORNWALL 4417, BOYS KRAAL NO.17792 AND A OF BOYS KRAAL NO.2 TURN RIGHT AND PROCEED ALONG ROAD 204 AND ROAD 204, TURN LEFT AND PROCEED ALONG ROAD 204 TO THE INTERSECTION OF ROAD 204 AND ROAD 204 TO THE WITCH STORM TO THE WITCH STORM TO THE UNIVERSELY TO THE UNIVERS

ROUTE NO 9

FROM DANNHAUSER BUS RANK (MAGISTERIAL DISTRICT OF DANNHAUSER) TO KLIPROSE (KWAZULU) MAGISTERIAL DISTRICT OF DANNHAUSER) AD RETURN.

ROUTE DESCRIPTION

FROM DANNHAUSER BUS RANK ALONG WEST STREET TO THE JUNCTION WITH PROVINCIAL MAIN ROAD 35/1 AND PROVINCIAL MAIN ROAD 35/2 (KLIPKUIL 7995) CONTINUE RIGHT ALONG PROVINCIAL MAIN ROAD 35/1 TO THE JUNCTION WITH PROVINCIAL MAIN ROAD 38 AND PROVINCIAL MAIN ROAD 35/1, CONTINUE ALONG PROVINCIAL MAIN ROAD 38 (TRY AGAIN 8674) CRONJES FLAT 7506) ANGORA HILL STOP, BUCCLEUGH8712, ADENDORFF 14290 INTO KWAZULU NATAL ROAD ZM228 (HILL TOP 9314) CONTINUE ALONG KWAZULU ROAD ZM228 TO THE JUNCTION WITH AN UNNUMBERED KWAZULU ROAD (ROAD ZM228 TO THE JUNCTION WITH AN UNNUMBERED KWAZULU ROAD (NDLOVU'S KRAAL) CONTINUE RIGHT ALONG THIS UNNUMBERED ROAD VIA MOURNE FARM, SLIEVE DONALD, MOUNT JOHANNA MAGUBANE'S KRAAL (KEMPS HOEK) TO KLIPROSE AND RETURN ALONG THE SAME ROUTE.

FROM DANNHAUSER BUS RANK (MAGISTERIAL DISTRICT OF DANNHAUSER) TO KILKEEL (KWAZULU) (MAGISTERIAL DISTRICT OF DANNHAUSER) AND RETURN.

ROUTE DESCRIPTION:

ROUTE DESCRIPTION.
FROM DANNHAUSER BUS RANK ALONG WEST STREET TO THE JUNCTION WITH PROVINCIAL MAIN ROAD35/2 (KLIPKUIL 7995) CONTINUE RIGHT ALONG PROVINCIAL MAIN ROAD 35/1 VIA KLIPKUIL 7995 TO THE JUNCTION WITH PROVINCIAL MAIN ROAD 38 VIA TRY AGAIN8674 (OLD CAMBRIAN MINE STOP) CRONJES FLAT 7506, BUCCLEUG 8712 ADENDORFF 8712, ADENDORF 14290 INTO KWAZULU ROAD ZM.228 (HILL TOP 9314 CONTINUE ALONG KWÁZULU ROAD ZM.228 VIA DOORNKOP 2963 ANNIE 8798, ZAMOKWAKHE STORE, NELLIE 8853 TO KILKEEL BUŚ RANK (KILKEEL 9132) AND RETURN ALONG THE SAME ROUTE

ROUTE NO.11

FROM DANNHAUSER BUS RANK (MAGISTERIAL DISTRICT OF DANNHAUSER) VIA DIEPSLUITEN DOORNKOP ANNADALE SCHOOL TO KILKEEL9132 BUS RANK (MAGISTERIAL DISTRICT OF DANNHAUSER) AND RETURN.

ROUTE DESCRIPTION:
FROM DANNHAUSER BUS RANK ALONG WEST STREET TO THE JUNCTION WITH PROVINCIAL MAIN ROAD 35/2 AND PROVINCIAL MAIN ROAD 35/1
(KLIPKUIL 7995) CONTINUE RIGHT ALONG PROVINCIAL MAIN ROAD 35/1 VIA KLIPKUIL 7995 TO THE JUNCTION WITH PROVINCIAL MAIN ROAD 38 (TRY AGAIN 8674) CONTINUE LEFT ALONG PROVINCIAL MAIN ROAD VIA TRY AGAIN8674 (OLD CAMBRIAN MINE STOP) CRONJES FLAT 7506 BUCCLEUGH 712, ADENDROFF 14290 INTO KWAZULU ROAD ZM.228 VIS DOORNKOP 2963, ANNIE 8798 TO ZAMOKWAKHE STORE (JUNCTION WITH KWAZULU ROAD ZM.228 AND ZM.228 AND ZM.226 CONTINUE LEFT ALONG KWAZULU ROAD ZM.226 VIA ANNIE 8798 TO THE JUNCTION WITH AN UNNUMBERED KWAZULU ROAD (DIEPSLUITEN 4270) CONTINUE LEFT ALONG THIS UNNUMBERED KWAZULU ROAD VIA DIEPSLUITEN 4270 TO DOORNKOP AND ANNADALE SCHOOL (ANNADALE 2960) RETURN FROM ANNADALE SCHOOL VIA DOORNKOP, DIEPSLUITEN 4270 TO THE JUNCTION WITH KWAZULU ROAD ZM.226, CONTINUE RIGHT SLONG KWAZULU ROAD ZM.226 TO THE JUNCTION WITH KWAZULU ROAD ZM.228 (ANNIE 8798) FROM THIS JUNCTION CONITNUE LEFT ALONG KWAZULU ROAD ZM.228 VIA PLLIE 8853 (ZAMOKWAKHE STORE) ANNIE 8798, DOORNKOP 2963, HILL TOP 9314 INTO PROVINCIAL MAIN ROAD 38, CONTINUE ALONG PROVINCIAL MAIN ROAD 35 VIA ADENDORFF 1490 BUCCLEUGH 8712, CRONJES FLAT 7506, TRY AGAIN 8674 (OLD CAMBRIAN MINE STOP) TO THE JUNCTION WITH PROVINCIAL MAIN ROAD 35/1 (CONTINUE RIGHT ALONG PROVINCIAL MAIN ROAD 35/1 AD DRANNHORD STREET. CONTINUE LEFT ALONG WEST STREET TO DANNHAUSER BUS PROVINCIAL MAIN ROAD 35/1 AND PROVINCIAL MAIN ROAD 35/2 AND WEST STREET, CONTINUE LEFT ALONG WEST STREET TO DANNHAUSER BUS

ROUTE NO.12

FROM DANNHAUSER BUS RANK (MAGISTERIAL DISTRICT OF DANNHASUER) TO MBABANE COMBINED SCHOOL (KWAZULU) (MAGISTERIAL DISTRICT OF DANNHAUSER) AND RETURN.

ROUTE DESCRIPTION:
FROM DANNHAUSER BUS RANK ALONG WEST STREET TO THE JUNCTION WITH PROVINCIAL MAIN ROAD 35/2 (KLIPKUIL 7995) CONTINUE RIGHT
ALONG PROVINCIAL MAIN ROAD 35/1 TO THE JUNCTION WITH PROVINCIAL MAIN ROAD 35/1 AND PROVINCIAL MAIN ROAD 35/1 TO THE JUNCTION WITH PROVINCIAL MAIN ROAD 35/1 AND PROVINCIAL MAIN ROAD 38, CONTINUE LEFT ALONG
PROVINCIAL MAIN ROAD 38 VIA TRY AGAIN8674, CRONJES FLAT 7506, BUCCLEUGH 8712 ADENDORFF 14290, HILL TOP 9312 INTO KWAZULU ROAD
ZM 228, CONTINUE ALONG KWAZULU ROAD ZM 228 VIA DOORNKOP 2963, ZULU STOP (ANNIE 8798) ZAMOKWAKHE STORE (ANNIE 8798) DUMAKUDE
RESTAURANT (KILKEEL 9132) FROM DUMAKUDE RESTAURANT CONTINUE LEFT ALONG UNNUMBERED KWAZULU ROAD THROUGH THE MBABANE
RIVER AND CONTINUE ALONG THE SAME UNNUMBERED KWAZULU ROAD VIA DRAGAN NO8844, UITKYK, DRAGAN 8844 (KHUBEKA'S KRAAL ZENZELE TRADING STORE NEXT TO THE MBABANE COMBINED SCHOOL AND RETURN ALONG THE SAME ROUTE.

ROUTE NO.13
FROM OSIZWENI TOWNSHIP (MAGISTERIAL DISTRICT OF NEWCASTLE) VIA MADADENI TOWNSHIP, NEWCASTLE, SOWETO (MAGISTERIAL DISTRICT OF JOHANNESBURG) TO BELLE ÒMBRE BUS RANK, PRETORIA (MAGISTERÍAL DISTRICT OF PRETORIÁ) AND RETURN

ROUTE DESCRIPTION:

FORWARD JOURNEY: FROM OSIZWENI TOWNSHIP (MAGISTERIAL DISTRICT OF NEWCASTLE) ALONG UNNUMBERED ROAD TO483, TURN LEFT ALONG ROAD 483, TURN LEFT



LGKZNG08-2022-MAY

REGION: ALL

ALONG ZM.227 INTO MADADENI VIA SECTIONS: 1: 2: 3: 4; 5 & 6 AND RETURN TO ROAD 483, TURN RIGHT ALONG ROAD 483, TURN RIGHT ALONG ROAD 410, LEFT INTO ALBERT WESSELS DRIVE, RIGHT INTO FARADAY STREET, RIGHT INTO HARDWICK STREET, LEFT INTO MURCHISON STREET, RIGHT INTO VOORTREKKER STREET, RIGHT INTO TERMINUS STREET TO THE NEWCASTLE BUS TERMINUS, RETURN ALONG TERMINUS STREET, TURN LEFT INTO MORTREKKER STREET, LEFT INTO YOUKRUST ROAD INTO AND ALONG 83 INTO AND ALONG M3, LEFT ALONG N1, LEFT ALONG N1, LEFT ALONG N1, LEFT ALONG N1, TO ACCESS ROAD INTO SOWETO TO AUTHORISED BUS RANK, RETURN ALONG THE SAME ACCESS ROAD AND PROCEED TO PRETORIA VIA N12, M1, N1, INTO AND ALONG R28 INTO AND ALONG POTGIETER STREET PRETORIA TO BELLE OMBRE BUS STATION.

RETURN JOURNEY:

FROM BELLE OMBRE BUS RANK PROCEED ALONG BOOM STREET, RIGHT INTO SCHUBART STREET, LEFT INTO POTGIETER STREET, INTO AND ALONG R28 INTO AND ALONG N1 AND CONTINUE ALONG FORWARD JOURNEY IN REVERSE.

ALTERNATIVELY FOLLOW PRESCRIBED ROUTE AS DETERMINED BY RELEVANT LOCAL AUTHORITIES

SUBJECT TO THE CONDITION THAT ON THE FORWARD JOURNEY NO PASSENGERS SHOULD BE PICKED UP AFTER ENTERING THE MAGISTERIAL DISTRICT OF ALBERTON AND ON THE RETURN JOURNEY NO PASSENGERS SHOULD BE SET DOWN BEFORE LEAVING THE MAGISTERIAL DISTRICT OF ALBERTON.

FROM NGISANA AT JUNCTION ROAD272 AND D.114, MAGISTERIAL DISTRICT OF DUNDEE TO SOWETO TOWNSHIP, MAGISTERIAL DISTRICT OF JOHANNESBURG AND RETURN.

ROUTE DESCRIPTION: FROM NGISANA AT JUNCTION ROAD272 AND D.114, MAGISTERIAL DISTRICT OF DUNDEE, PROCEED ALONG D114 RIGHT ALONG D280, RIGHT ALONG 38 INTO AND ALONG ZM228, LEFT ALONG ZM226, LEFT ALONG ZM228, LEFT ALONG ROAD 483, TURN RIGHT ALONG ZM21 INTO MADADENI VIA SECTIONS 1, 2, 3, 4, 5 & 6 AND RETURN TO ROAD 433, TURN RIGHT ALONG ROAD 483, TURN RIGHT ALONG ROAD 410 FARADAY STREET, RIGHT INTO HARDWICK STREET, LEFT INTO MURCHISON STREET, RIGHT INTO VOORTREKKER STREET, RIGHT INTO TERMINUS STREET TO THE NEWCASTLE BUS TERMINUS, RETURN ALONG TERMINUS STREET, TURN LEFT INTO VOORTREKKER STREET, LEFT INTO MURCHISON STREET, LEFT INTO HARDWICK STREET, RIGHT INTO VOORTREKKER STREET, LEFT INTO MURCHISON STREET, LEFT INTO HARDWICK STREET, RIGHT INTO VOLKSRUST ROAD INTO AND ALONG ROAD R23 INTO AND ALONG ROAD R23 INTO AND ALONG N3, LEFT ALONG N.12 RIGHT ALONG N.1 TO ACCESS ROAD INTO SOWETO TO AUTHORISED BUS RANK AND RETURN ALONG THE SAME ROUTE.

(ALTERNATIVELY FOLLOW ROUTE PRESCRIBED BY RELEVANT LOCAL AUTHORITIES)

ROUTE NO.15

PERSONS AND THEIR PERSONAL EFFECTS:

FROM: DANNHAUSER BUS RANK (MAGISTERIAL DISTRICT OF DANNHAUSER) TO SOWETO TOWNSHIP (MAGISTERIAL DISTRICT OF JOHANNESBURG) AND RETURN.

ROUTE DESCRIPTION

ROUTE DESCRIPTION:
FROM DANNHAUSER BUS RANK, MAGISTERIAL DISTRICT OF DANNHAUSER, PROCEED ALONG WEST STREET, TURN RIGHT ALONG ROAD35 LEFT
ALONG ROAD 38, INTO AND ALONG ZM228 TO JUNCTION WITH ZM.226, TUNR RIGHT AND PROCEED ALONG UNNUMBERED/JUNNAMED ROAD TO
AUTHORISED OSIZWENI BUS RANK (TOP RANK) CONTINUE ALONG UNNUMBERED/JUNNAMED ROAD TO 483, TURN LEFT ALONG ROAD 483 TURN LEFT
ALONG ZM.227 INTO MADADENI VIA SECTIONS: 1, 2, 3, 4, 5 & 6 AND RETURN TO ROAD 483, TURN RIGHT ALONG ROAD 483, TURN RIGHT ALONG ROAD 483, TURN LEFT
ALONG ZM.227 INTO ALBERT WESSELS DRIVE, RIGHT INTO FARADAY STREET, RIGHT INTO HARDWICK STREET, LEFT INTO MUSRCHISON STREET, RIGHT
INTO VOORTREKKER STREET, RIGHT INTO TERMINUS STREET TO THE NEWCASTLE BUS TERMINUS, RETURN ALONG TERMINUS STREET, TURN LEFT
INTO VOORTREKKER STREET, LEFT INTO MURCHISON STREET, LEFT INTO HARDWICK STREET, RIGHT INTO VOLSRUST ROAD INTO AND ALONG &
INTO AND ALONG NS, LEFT INTO HEIDELBURG ROAD (R103) ALRODE, LEFT INTO VEREENIGING ROAD, RIGHT INTO POTGIETER STREET, LEFT INTO
BOSWORTH STREET PROCEEDING INTO AND ALONG ACCESS ROAD TO NATALSPRUIT HOSPITAL, RETURN ALONG THE SAME ROUTE TO JUNCTION
WITH MS. TURN LEFT ALONG NS, DENEMBER OF ALONG MY ALL SPRUIT HOSPITAL, RETURN ALONG THE SAME ROUTE TO JUNCTION
WITH MS. TURN LEFT ALONG NS, DENEMBER OF ALONG MY ALONG MY ALONG THE SAME ROUTE TO JUNCTION WITH N3, TURN LEFT ALONG N3 (DENVER HOSTEL) LEFT ALONG N17 LEFT ALONG N12, RIGHT ALONG N11 TO ACCESS ROAD INTO SOWETO TO AUTHORISED BUS RANK AND RETURN ALONG THE SAME ROUTE.

ALTERNATIVELY FOLLOW ROUTE PRESCRIBED BY RELEVANT LOCAL AUTHORITIES.

ROUTE NO.16

PERSONS AND THEIR PERSONAL EFFECTS:

FROM: DANNHASUER BUS RANK, MAGISTERIAL DISTRICT OF DANNHAUSER, PROCEED ALONG WEST STREET, TURN RIGHT ALONG ROAD35 LEFT ALONG ROAD 38, INTO AND ALONG ZM228 TO JUNCTION WITH ZM226 TURN RIGHT AND PROCEED ALONG UNNUMBERED/UNNAMED ROAD TO AUTHORISED OSIZWENI BUS RANK (TOP RANK) CONTINUE ALONG UNNUMBERED/UUNAMED ROAD TO ROAD 483, TURN LEFT ALONG ROAD 483 TURN LEFT ALONG ZM227 INTO MADADENI VIA SECTIONS 1, 2, 3, 4, 5 & 6 AND RETURN TO ROAD 483, TURN RIGHT ALONG ROAD 483 TURN RIGHT ALONG ROAD 410 LEFT INTO ALBERT WESSELS DRIVE, RIGHT INTO FARADAY STREET, RIGHT INTO HARDWICK STREET, LEFT INTO MURCHISON STREET, RIGHT INTO VOORTREKKER STREET, RIGHT INTO TERMINUS STREET TO NEWCASTLE BUS TERMINUS RETURN ALONG TERMINSU STREET, TURN LEFT INTO OVORTREKKER STREET, LEFT INTO MURCHISON STREET, LEFT INTO HARDWICK STREET, RIGHT INTO VOLSRUST ROAD, INTO AND ALONG R23 INTO AND ALONG N3, LEFT INTO HEIDELBURG ROAD (ROAD 103) ALRODE, LEFT INTO VEREENIGING ROAD, RIGHT INTO POTGIETER STREET, LEFT INTO BOSWORTH STREET PROCEEDING INTO AND ALONG ACCESS ROAD TO NATALSPRUIT HOSPITAL RETURN ALONG THE SAME ROUTE TO JUNCTION WITH N3 TURN LEFT ALONG N3 (DENVER HOSTEL) LEFT ALONG N17, LEFT ALONG N12, RIGHT ALONG N11 TO ACCESS ROAD INTO SOWETO TO AUTHORISED BUS RANK AND RETURN ALONG THE SAME ROUTE.

ALTERNATIVELY FOLLOW ROUTE PRESCRIBED BY RELEVANT LOCAL AUTHORITIES.

PERSONS AND THEI EPRSONAL EFFECTS:

FROM: NEWCASTLE BUS TERMINUS MAGISTERIAL DISTRICT OF NEWCASTLE TO LENASIA AND RETURN.

ROUTE DESCRIPTION

ROUTE DESCRIPTION:
FROM NEWCASTLE BUS TERMINUS, MAGISTERIAL DISTRICT OF NEWCASTLE PROCEED ALONG TERMINUS STREET, VOORTREKKER STREET,
MURCHISON STREET, HARDWICK STREET, VOLKSRUST ROAD, ROUTE R3, N3, M2 (WEST) LOVEDAY OFF-RAMP, TRUMP STREET, WEST STREET,
COMMISIONER STREET, MARKET STREET, MAIN ROAD INTO ORIENTAL PLAZA (FORDSBURG) RETURN ALONG MAIN STREET, MARKET STREET, WEST
STREET, BOOYSEND ROAD M1, N1, R29 (MAROKA BYPASS) R554 TO LENASIA VIA ROUTES AND TO TERMINAL POINT AS PRESCRIBED BY THE RELEVANT LOCAL AUTHORITY AND RETURN ALONG THE SAME ROUTE.

PROVISO:

(I) SHOULD THE ABOVE ROUTE DESCRIPTION AT ANY TIME NOT COMPLY WITH STATUTORY, TRAFFIC OR OTHER REQUIREMENTS A ROUTE AS CLOSE BETWEEN THERETO AS IS PRACTICALLY POSSIBLE AND WHICH IS APPROVED BY RELEVANT LOCAL AUTHORITIES WILL BE FOLLOWED.



LGKZNG08-2022-MAY

REGION: ALL

(II) PERSONS ARE TO BE CONVEYED ON A BUS WITH A CARRYING CAPACITY OF NOT LESS THAN60 PERSONS.

ROUTE NO.18

PERSONS AND THEIR PERSONAL EFFECTS:

FROM: DANNHAUSER BUS RANK (MAGISTERIAL DISTRICT OF DANNHAUSER) TO PALM SPRING EVATON (MAGISTERIAL DISTRICT OF VANDERBYPARK)

FROM DANNHAUSER BUS RANK, MAGISTERIAL DISTRICT OF DANNHAUSER, PROCEED ALONG WEST STREET, TURN RIGHT ALONG ROAD35 LEFT AND RETURN ALONG THE SAME ROUTE

ROUTE NO.19

PERSONS AND THEIR PERSONAL EFFECTS:

FROM: OSIZWENI TOWNSHIP (MAGISTERIAL DISTRICT OF NEWCASTLE) TO SOWETO TOWNSHIP (MAGISTERIAL DISTRICT OF JOHANNESBURG) AND

ROUTE DESCRIPTION

FROM OSIZWENI TOWNSHIP (MAGISTERIAL DISTRICT OF NEWCASTLE) ALONG UNNUMBERED ROAD TO ROAD483 TURN LEFT ALONG ROAD 483, TURN LEFT ALONG ROAD 483, TURN LEFT ALONG ROAD 483, TURN RIGHT AL ROAD 410 LEFT INTO ALBERT WESSELS DRIVE, RIGHT INTO FARADAY STREET, RIGHT INTO HARDWICK STREET, LEFT INTO MURCHISON STREET, RIGHT INTO VOORTREKKER STREET, RIGHT INTO THE NEWCASTLE BUS TERMINUS, RETURN ALONG TERMINUS STREET TURN LEFT INTO VOORTREKKER STREET, LEFT INTO MURCHISON STREET, LEFT INTO HARDWICK STREET, RIGHT INTO VOLKSRUST ROAD INTO AND ALONG R23 INTO AND ALONG N3 LEFT INTO HEIDELBERG ROAD (R103) (ALRODE) LEFT INTO VEREENIGING, RIGHT INTO POTGIETER STREET, LEFT INTO BOSWORTH STREET PROCEEDING INTO AND ALONG ACCESS ROAD TO NATLSPRUIT HOSPITAL RETURN ALONG THE SAME ROUTE TO JUNCTION WITH N3 TURN LEFT ALONG N3 AUTHORISED BUS RANK AND RETURN ALONG THE SAME ROUTE.

ALTERNATIVELY: FOLLOW ROUTE PRESCRIBED BY RELEVANT LOCAL AUTHORITIES

SUBJECT TO THE CONDITION THAT ON THE FORWARD JOURNEY NO PERSONS SHOULD BE PICKED UP AFTER SET DOWN BEFORE LEAVING THE MAGISTERIAL DISTRICT OF ALBERTON.

FROM: DANNHAUSER BUS RANK (MAGISTERIAL DISTRICT OF DANNHAUSER) TO SOWETO (MAGISTERIAL DISTRICT OF GAUTENG) AND RETURN.

FROM DANNHAUSER BUS RANK, MAGISTERIAL DISTRICT OF DANNHAUSER, PROCEED ALONG WEST STREET, TURN RIGHT ALONG ROAD35, LEFT ROM DANNHAUSER BUS RANK, MAGISTERIAL DISTRICT OF DANNHAUSER, PROCEED ALONG WEST STREET, TURN RIGHT ALONG ROAD36, LEFT ALONG ROAD 38 INTO AND ALONG ZM228 TO THE JUNCTION WITH ZM226 TURN RIGHT AND PROCEED ALONG UNNUMBERED/UNNAMED ROAD TO AUTHORISED OSIZWENI BUS RANK (TOP RANK) CONTINUE ALONG UNNUMBERED/UNNAMED ROAD TO ROAD 483 TURN LEFT ALONG ROAD 483 TURN LEFT ALONG ZM227 INTO MADADENI VIA SECTIONS 1, 2, 3, 4, 5 & 6 AND RETURN TO ROAD 483, TURN RIGHT ALONG ROAD 410 LEFT INTO ALBERT WESSELS DRIVE, RIGHT INTO FARADAY STREET RIGHT INTO HARDWICK STREET, LEFT INTO MURCHISON STREET, RIGHT INTO VOORTREKKER STREET, RIGHT INTO TERMINUS STREET TO THE NEWCASTLE BUS TERMINUSRETURN ALONG TERMINUS STREET, TURN LEFT INTO VOORTREKKER STREET, LEFT INTO HARDWICK STREET, RIGHT INTO VOUSKSRUST ROAD, LEFT ALONG ROAD211 (R34) RIGHT INTO MEMEL ALONG SEUFEES STREET, TURN LEFT INTO MEMEL TOWNSHIP BUS STOP, FOOM MEMEL TOWNSHIP BUS STOP TRAVEL ALONG SEUFEES STREET TURN RIGHT INTO BENEFES STREET TURN RIGHT INTO BUS STOP TRAVEL ALONG SEUFEES STREET TURN RIGHT LINTO MURCHISCH MEMBEL TOWNSHIP, LEFT INTO CHURCH STREET, RIGHT INTO CILIERS STREET, LEFT INTO BRAKLEGGTE STREET, TRAVEL ALONG SCOAD R34, RIGHT ALONG ROAD R34, RIGHT RICH RAMADALIHLE TOWNSHIP, LEFT INTO CHURCH STREET, RICHT INTO M36 (VOSLOORUS) BARRY MARAIS ROAD TURN LEFT INTO CHURCH STREET RICHT INTO M36 (VOSLOORUS) BARRY MARAIS ROAD TURN LEFT INTO R103 (KLIPRIVER) PROCEED ALONG KLIPRIVER TOWARDS ALBERTON TURN LEFT INTO M36 (BARRY MARAIS ROAD) TURN LEFT INTO R103 (ALBERTON) KEEP LEFT AT Y JUNCTION PROCECED TO 4 WAY INTERSECTION TURN LEFT INTO M37 (KATHLEHONG) TURN RIGHT LEFT INTO NO M37 (KATHLEHONG) TURN RIGHT TO TURN RIGHT LEFT INTO M37 (KATHLEHONG) TURN RIGHT LEFT INTO R103 (ALBERTON) KEEP LEFT AT Y-JUNCTION PROCEED ALONG R03 TO ALBERTON TURN LEFT INTO M37 (KATHLEHONG) TURN RIGHT INTO MASIKANE STREET, TURN RIGHT INTO MOCHACHOS PARKING, TURN LEFT INTO MASAKANE STREET, TURN LEFT INTO R03 (ALBERTON) LEFT INTO R103 (ALBERTON) HEIDELBERG ROAD – TURN RIGHT INTO N3 TURN LEFT ALONG N3 INTO (DENVER HOSTEL) LEFT ALONG N17, LEFT ALONG N12, RIGHT ALONG N11 TO ACCESS ROAD INTO SOWETO TO AUTHORISED BUS RANK AND RETURN ALONG THE SAME ROUTE.

CONVEYANCE OF A PARTY OF SCHOALRS OR STUDENTS FROM ANY EDUCATIONAL INSTITUTION OR BOY SCOUTS, VOORTREKKERS OR MEMBERS OF ANY SIMILAR ORGANISATION TRAVELLING TOGETHER OR ATTENDING A CAMP, PICNIC OR OTHER GATHERING OR A PARTY VISITING ANY PLACE FOR

I) ATTENDING ANY RELIGIOUS GATHERING OR A WEDDING OR A FUNERAL OR;

II) TAKING PART IN A PICNIC, CONCERT OR OTHER FORM OF AMUSEMENT OR; III) JOINTLY TAKING PART IN OR ATTENDING ANY COMPETITION OR GAME, PROVIDED THAT THE SAME PASSENGERS CONVEYED ON THE FORWARD JOURNEY BE CONVEYED BACK TO THE EMBARKATION POINT AND PROVIDED FURTHER THAT NO INTERMEDIATE PASSENGERS BE PICKED UP OR SE DOWN EN ROUTE:

DOWN EN ROUTE;
THE CONVEYANCE OF PERSONS WHO HAVE ORGANISED THEMSELVES AS A GROUP AND THEIR PERSONAL EFFECTS FROM POINTS WITHIN THE REPUBLIC OF SOUTH AFRICA TO POINTS WITHIN THE REPUBLIC OF SOUTH AFRICA AND RETURN. CONVEYANCE OF A PARTY OF SCHOLARS OR STUDENTS FROM ANY EDUCATIONAL INSTITUTION OR BOY SCOUTS, VOORTREKKERS OR MEMBERS OF ANY SIMILAR ORGANISATIONS, TRAVELLING TOGETHER OR ATTENDING A CAMP, PICNIC OR OTHER GATHERING OR A PARTY VISITING ANY PLACE FOR THE PURPOSE OF:

(I) ATTENDING ANY RELIGIOUS GATHERING—OR A WEDDING OR A FUNERAL; OR
(II) TAKING PART IN A PICNIC, CONCERT OR OTHER FORM OF AMUSEMENTS; OR
(II) JOINTLY TAKING PART IN OR ATTENDING ANY COMPETITION OR GAME;
PROVIDED THAT THE SAME PASSENGERS CONVEYED ON THE FORWARD JOURNEY BE CONVEYED BACK TO THE EMBARKATION POINT AND PROVIDED FURTHER THAT NO INTERMEDIATE PASSENGERS BE PICKED UP OR SET DOWN EN ROUTE.



LGKZNG08-2022-MAY

REGION: ALL

1)	Application Number: APP0140419	2)	Gazette Number: LGKZNG08-2022-MAY		
3)	Applicant: L BIYELA ID NO. 9112215960083 Association: INSELENI TAXI ASSOCIATION	4)	Applicant Address: P O BOX 82184 EMPANGENI 3880		
5)	Existing Licence Holder: FB MATHABA ID NO. 7506165630087	6)	Existing Licence Holder Address: P O BOX 81894 EMPANGENI		
			3880		
7)	Type of application: NORMAL TRANSFER	8)	Operating Licence Number: LGKZN0703000768		
9)	Vehicle Type: MINIBUS	10)	1 X 15 (SEATED) + 0 (STANDING)		
11)	Region: KING CETSHWAYO				
12.1	2207W32207W300053133 - NSELENI TO RICHARDS BAY.				
	FROM NSELENI TAXI RANK INTO N2, INTO R34 AND PROCEED INTI INDUSTRIES, INTO HABOUR, AND INTO RICHARDS BAY TAXI RAN		AND INTO BRACKEHAM ROAD, INTO ALTON ROAD, INTO BUSINESS		
12.2	12.2 2207W322074410053135 - NSELENI TO MTUBATUBA				
	NSELENI TAXI RANK TURN LEFT INTO N2, PROCEED ALONG N2 AND TURN RIGHT INTO R102 & PROCEED TO MTUBATUBA TAXI RANK AND RETURN.				
12.3	12.3 2207W32100DX10053137 - NSELENI TO MKUZE				
NSELENI INTO N2, PROCEED ALONG N2, TURN LEFT INTO MKHUZE TAXI RANK AND RETURN.			RETURN.		
12.4 2207W32100DX10053139 - NSELENI TO EMPANGENI NSELENI TAXI RANK TO EMPANGENI TURN RIGHT JOINING № SOUTH DRIVING TO EMPANGENI RAIL, TURN RIGHT LEAVING № TO R34 F EMPANGENI RAIL, TURN LEFT TO MAIN ROAD THEN TURN RIGHT BY USING TANNER ROAD, LEAVE TANNER ROAD STRAIGHT TO THE T EMPANGENI RAIL, THEN DRIVE TO EMPANGENI UP TOWN BY USING TANNER ROAD, TURN LEFT JOINING MAXWELL STREET, TURN LEFT EMPANGENI TAXI RANK AND RETURN.					
			R ROAD, LEAVE TANNER ROAD STRAIGHT TO THE TAXI RANK AT		
12.5	2207W32100DX10053142 - NSELENI TO MKHOMA				

FROM NSELENI TAXI RANK INTO BHEJANE ROAD, PROCEED ALONG BHEJANE, PASS MKHOMA (PICK UP PASSENGERS), MKHOMA TAXI RANK AND RETURN.



LGKZNG08-2022-MAY

REGION: ALL

Gazette Number: LGKZNG08-2022-MAY

Application Number: APP0140421 1)

Applicant: CHIPPAS BUS SERVICE CC 3) ID NO. 2000/072998/23 Association: NOT AVAILABLE

Existing Licence Holder: G H DESAI T/A CHIPPAS BUS SERVICE

5) ID NO. 5601145073086

Applicant Address: 4)

P O BOX 91 DANHAUSER 3080

2)

Existing Licence Holder Address: 6) P O BOX 91

DANHAUSER

3080

7) Type of application: NORMAL TRANSFER

Vehicle Type: BUS Region: UTHUKELA

11)

8) Operating Licence Number: LGKZN0301000497

10) 1 X 65 (SEATED) + 12 (STANDING)

KZPRERC2753616 - VARIOUS BUS ROUTES - CHIPPAS BUS SERVICE 12.1

ROUTE DESCRIPTION:

CIRCLE ROUTE DANNHAUSER TO DANNHAUSER VIA MOY FARM

PASSENGERS AND THEIR PERSONAL EFFECTS: (EXCLUDING LIVESTOCK)

FROM DANNHAUSER TO MOY FARM COMMENCING AT THE DANNHAUSER BUS RANK AND THEN PROCEEDING ALONG WEST STREET TO WHERE IT MEETS PROVINCIAL ROAD 35/1 THEN TURN RIGHT AND PROCEED ALONG THAT ROAD TO WHERE PROVINCIAL ROAD NO38 BRANCHES OFF IT THEN TURN LEFT ALONG PROVINCIAL ROAD NO38 BRANCHES OFF IT THEN TURN LEFT ALONG PROVINCIAL ROAD NO38 BRANCHES OFF IT THEN TURN LEFT ALONG PROVINCIAL ROAD DAST OF THE INTERSECTION OF PROVINCIAL ROAD DAST OF THE FACK BY ALLUE OF STOP ON THE FARM HILLTOP STOP ON THE FARM THIRST COPEN IN THE TOPP IT THEN TURN RIGHT ONTO THE FARM THIRST AND PROCEED ALONG AN UNDESIGNATED ROAD THROUGH THE FARM THIRST ONTO THE FARM MOY THEN PROCEED STILL ON THE UNDESIGNATED ROAD THROUGH THAT FARM BACK ONTO THE FARM ALLEEN NOT PAST ALLEEN STORE THEN THROUGH THAT FARM BACK ONTO THE FARM ALLEEN NOT THE FARM ALLEEN NOT THE FARM ALLEEN NOT THE FARM ALLEEN NOT THE FARM ALLEEN STORE THEN THROUGH THE FARM BACK ONTO THE FARM ALLEEN NOT THE FARM ALLEEN STORE THEN THROUGH THE FARM SHOWN THE FARM ALLEEN STORE THEN THROUGH THE FARM SHOWN THE FARM ALLEEN STORE THE PROCEED FURTHER ONTO THE FARM RELLIE THAN ALONG THE BOUNDARY OF THE FARM WITH THE FARM ANNIE TO KWA-ZULU GOVT ROAD ZM228 AT ZAMOKWAKE STORE, (MDAKANE STOP) THEN TURN LEFT ALONG THE ROAD AND RETURN TO DANNHAUSER BUS RANK BY WAY OF ROAD ZM228, PROVINCIAL ROAD NO.38, PROVINCIAL ROAD 35/1 AND WEST STREET STOPPING AT THE FSTORS REF! ECTED ON THE FORWARD, JOUINNEY. THE STOPS REFLECTED ON THE FORWARD JOURNEY

ROUTE NO. 2:

DANNHAUSER TO NEWCASTLE

DANNHAUSER TO NEWCASTLE
PASSENGERS AND THEIR PERSONAL EFFECTS (EXCLUDING LIVESTOCK) FROM DANNHAUSER BUS RANK, MAGISTERIAL DISTRICT OF DANNHAUSER,
PROCEED ALONG WEST STREET, TURN RIGHT ALONG ROAD35, LEFT ALONG ROAD 38 INTO AND ALONG ZM. 228, TURN RIGHT ALONG UNNAMED /
UNNUMBERED ROAD TO NEW EKUTHULENI SQUATTER CAMP, RETURN TO AND TURN RIGHT ALONG ZM228 TO JUNCTION WITH ZM. 226 TURN RIGHT
ALONG UNNUMBERED/UNNAMED ROADS TO JUNCTION WITH ROAD 483, TURN LEFT ALONG ROAD 483, RIGHT ALONG ZM. 227, LEFT INTO AN
UNNUMBERED ROAD FORMING THE SOUTHERN BOUNDARY OF MADADENI, RIGHT INTO AN UNNUMBERED ROAD TO THE MADADENI HOSPITAL,
RETURN ALONG THIS ROAD AND TURN RIGHT ALONG THE AFORESAID BOUNDARY ROAD PASSING THE MADADENI COURT HOUSE, TURN RIGHT
ALONG ROAD 483, TURN AT KEYS STORE, TURN RIGHT INTO ALBERT WESSELS DRIVE THROUGH THE NEWCASTLE INDUSTRIAL AREA AND ACROSS
ROAD 410 TURN RIGHT ALONG FARADAY STREET, RIGHT INTO HARDWICK STREET, LEFT INTO MURCHISON STREET, RIGHT INTO VOORTREKKER
STREET, RIGHT INTO TERMINUS STREET TO THE NEWCASTLE BUS TERMINUS AND RETURN ALONG THE SAME ROUTE.

ALTERNATIVELY:

FOLLOW THE AFORESAID ROUTE SAVE THAT AFTER PASSING MADADENI COURT HOUSE TURN TIGHT INTO ROAD483, RIGHT INTO ROAD 410 AND LEFT INTO ALBERT WESSELS DRIVE CONTINUING AS AFORESAID AND RETURNING ALONG THE SAME ROUTE.

AND ALTERNATIVELY: FOLLOW ROUTE PRESCRIBED BY RELEVANT LOCAL AUTHORITIES.

ROUTE NO. 3:

DANNHAUSER TO NEWCASTLE: VIA MDAKAE

FROM DANNHAUSER BUS RANK (MAGISTERIAL DISTRICT OF DANNHAUSER) PROCEED ALONG WEST STREET, TURN RIGHT ALONG ROAD35, LEFT ALONG ROAD 38 INTO AND ALONG ZM228, TURN LEFT ALONG ZM226, TURN RIGHT ALONG ZD.1339 TO EMBABANE SCHOOL, RETURN ALONG ZD.1339 AND TURN LEFT ALONG ZM226 TURN LEFT ALONG ZM228 LEFT ALONG ROAD 483, RIGHT ALONG ZM227, LEFT INTO AN UNNUMBERED ROAD FORMING THE SOUTHERN BOUNDARY OF MADADENI RIGHT INTO AN UNNUMBERED ROAD TO MADADENI HOSPITAL, RETURN ALONG THIS ROAD AND TURN RIGHT ALONG THE AFORESAID BOUNDARY ROAD PASSING THE MADEDENI COURT HOUSE, TURN RIGHT ALONG ROAD483, TURN AT KEY STORES, TURN RIGHT INTO ALBERT WESSELS DRIVE THROUGH THE NEWCASTLE INDUSTRIAL AREA AND ACROSS ROAD410, TURN RIGHT ALONG FARADAY STREET, RIGHT INTO HARDWICK STREET, LEFT INTO MURCHISON STREET, RIGHT INTO VOORTREKKER STREET, RIGHT INTO TERMINUS STREET TO THE NEWCASTLE RIJS TERMINIS AND PETILIPA ALONG THE SAME POLITE STREET TO THE NEWCASTLE BUS TERMINUS AND RETURN ALONG THE SAME ROUTE

FOLLOW THE AFORESAID ROUTE SAVE THAT AFTER PASSING MADADENI COURT HOUSE, TURN RIGHT INTO ROAD483, RIGHT INTO ROAD 410 AND LEFT INTO ALBERT WESSELS DRIVE CONTINUING AS AFORESAID AND RETURNING ALONG THE SAME ROUTE.

ALTERNATIVELY: FOLLOW ROUTE PRESCRIBED BY RELEVANT LOCAL AUTHORITIES.

ROUTE NO.4:
FROM OSIZWENI TOWNSHIP (MAGISTERIAL DISTRICT OF NEWCASTLE) VIA MADADENI TOWNSHIP TO SOWETO TOWNSHIP (MAGISTERIAL DISTRICT OF JOHANNESBURG) AND RETURN.

ROUTE DESCRIPTION:
FROM OSIZWENI TOWNSHIP (MAGISTERIAL DISTRICT OF NEWCASTLE) ALONG UNNUMBERED ROAD TO ROAD483, TURN LEFT ALONG ROAD 483,
TURN LEFT ALONG ZM.227 INTO MADADENI VIA SECTIONS 1:2:3:4:5 & 6 AND RETURN TO ROAD 483, TURN RIGHT ALONG ROAD 483 TURN RIGHT ALONG
ROAD 410, LEFT INTO ALBERT WESSELS DRIVE, RIGHT INTO FARADAY STREET RIGHT INTO HARWICK STREET, LEFT INTO MURCHISON STREET, RIGHT
INTO VOORTREKKER STREET, RIGHT INTO TERMINUS STREET TO NEWCASTLE BUS TERMINUS, RETURN ALONG TERMINUS STREET TURN LEFT INTO
VOORTREKKER STREET, LEFT INTO MURCHISON STREET, LEFT INTO HARDWICK STREET, RIGHT INTO VOLKSRUST ROAD INTO AND ALONG 83 INTO
AND ALONG N3 (DENVER HOSTEL) LEFT ALONG N17 (JEPPE STREET) LEFT ALONG N13 (KLEIN STREET) RIGHT ALONG N11 (PLAIN STREET) TO
ACCESS ROAD INTO SOWETO TO AUTHORISED BUS RANK AND RETURN ALONG THE SAME ROUTE.

ALTERNATIVELY FOLLOW ROUTE PRESCRIBED BY RELEVANT LOCAL AUTHORITIES



GAZETTE LGKZNG08-2022-MAY **REGION: ALL**

RESTRICTION

LICCT TO THE CONDITION THAT THIS TRANSPORTATION MAY BE CONDUCTED ONLY BY MEANS OF A SINGLE DECKER CAPACITY OF PASSENGERS.

ROUTE NO.5 MAIL BAGS FROM DANHAUSER POST OFFICE TO DANHAUSER AND FROM DURNACOL POST OFFICE AND FROM DURNACOL POST OFFICE TO DANHAUSER.

PERSONS AND THEIR PERSONAL EFFECTS (EXCLUDING LIVESTOCK) ON ALL TRIPS BETWEEN DANNHAUSER AND DNC3 AND DNC 5: EXTRA TRIPS IF AND WHEN NECESSAF

FROM DANNHAUSER OR DNC NO.3, DURNACOL AND RETURN (MAGISTERIAL DISTRICT OF DANNHAUSER)

FROM DANNHAUSER TO DNC NO.5 DURNACOL (MAGISTERIAL DISTRICT OF DANNHAUSER) AND RETURN.

FROM DANNHAUSER ONTO ROAD P204 TO JUNCTION ROAD N3, THEN TURN LEFT ONTO ROAD N.3 TO JUNCTION DNC NO.5, DURNACOL HOSTEL AND THEN TURN LEFT FORM N.3 TO DNC NO.5 DURNACOL HOSTEL AND RETURN VIA THE SAME ROUTE TO DANNHAUSER.

ROUTE NO.8
FROM DANNHAUSER TO DURNACOL NO.3 AND DURNACOL NO.5 AND RETURN (MAGISTERIAL DISTRICT OF DANNHAUSER) DEPART DANNHAUSER BUS
RANK SITUATED IN WEST STREET, DANNHAUSER, MAGISTERIAL DISTRICT OF DANNHAUSER AND PROCEED TO THE INTERSECTION OF WEST STREET
AND ROAD 204 TURN LEFT AND PROCEED ALONG ROAD D204 VIA DANNHAUSER TOWN TO THE INTERSECTION OF ROAD 204 AND ROAD 206 WHERE LEFT AND PROCEED TO THE DURNACOL NO.5 AND RETURN TO DANNHAUSER RANK VIA SAME ROUTE.

ROUTE NO.9

FROM DANNHAUSER BUS RANK (MAGISTERIAL DISTRICT OF DANNHAUSER) TO KLIPROSE (KWAZULU) MAGISTERIAL DISTRICT OF DANNHAUSER) AD

ROUTE DESCRIPTION

ROUTE DESCRIPTION
FROM DANNHAUSER BUS RANK ALONG WEST STREET TO THE JUNCTION WITH PROVINCIAL MAIN ROAD 35/1 AND PROVINCIAL MAIN ROAD 35/2
(KLIPKUIL 7995) CONTINUE RIGHT ALONG PROVINCIAL MAIN ROAD 35/1 TO THE JUNCTION WITH PROVINCIAL MAIN ROAD 38 AND PROVINCIAL MAIN
ROAD 35/1, CONTINUE ALONG PROVINCIAL MAIN ROAD 38 (TRY AGAIN 8674) CRONJES FLAT 7506) ANGORA HILL STOP, BUCCLEUGH8712, ADENDORFF
14290 INTO KWAZULU NATAL ROAD ZM228 (HILL TOP 9314) CONTINUE ALONG KWAZULU ROAD ZM228 TO THE JUNCTION WITH AN UNNUMBERED
KWAZULU ROAD (NDLOVU'S KRAAL) CONTINUE RIGHT ALONG THIS UNNUMBERED ROAD VIA MOURNE FARM, SLIEVE DONALD, MOUNT JOHANNA
MAGUBANE'S KRAAL (KEMPS HOEK) TO KLIPROSE AND RETURN ALONG THE SAME ROUTE.

FROM DANNHAUSER BUS RANK (MAGISTERIAL DISTRICT OF DANNHAUSER) TO KILKEEL (KWAZULU) (MAGISTERIAL DISTRICT OF DANNHAUSER) AND RETURN.

ROLITE DESCRIPTION

ROUTE DESCRIPTION.
FROM DANNHAUSER BUS RANK ALONG WEST STREET TO THE JUNCTION WITH PROVINCIAL MAIN ROAD35/2 (KLIPKUIL 7995) CONTINUE RIGHT ALONG PROVINCIAL MAIN ROAD 35/1 VIA KLIPKUIL 7995 TO THE JUNCTION WITH PROVINCIAL MAIN ROAD 38 VIA TRY AGAIN8674 (OLD CAMBRIAN MINE STOP) CRONJES FLAT 7506, BUCCLEUG 8712 ADENDORFF 8712, ADENDORF 14290 INTO KWAZULU ROAD ZM.228 (HILL TOP 9314 CONTINUE ALONG KWAZULU ROAD ZM 228 VIA DOORNKOP 2963 ANNIE 8798, ZAMOKWAKHE STORE, NELLIE 8853 TO KILKEEL BUS RANK (KILKEEL 9132) AND RETURN ALONG THE SAME ROUTE.

ROUTE NO 11

FROM DANNHAUSER BUS RANK (MAGISTERIAL DISTRICT OF DANNHAUSER) VIA DIEPSLUITEN DOORNKOP ANNADALE SCHOOL TO KILKEEL9132 BUS RANK (MAGISTERIAL DISTRICT OF DANNHAUSER) AND RETURN.

ROUTE DESCRIPTION

ROUTE DESCRIPTION:
FROM DANNHAUSER BUS RANK ALONG WEST STREET TO THE JUNCTION WITH PROVINCIAL MAIN ROAD 35/2 AND PROVINCIAL MAIN ROAD 35/1
(KLIPKUIL 7995) CONTINUE RIGHT ALONG PROVINCIAL MAIN ROAD 35/1 VIA KLIPKUIL 7995 TO THE JUNCTION WITH PROVINCIAL MAIN ROAD 36 (TRY AGAIN 8674) CONTINUE LEFT ALONG PROVINCIAL MAIN ROAD VIA TRY AGAIN8674 (OLD CAMBRIAN MINE STOP) CRONJES FLAT 7506 BUCCLEUGH 712, ADENDROFF 14290 INTO KWAZULU ROAD ZM.228 VIS DOORNKOP 2963, ANNIE 8798 TO ZAMOKWAKHE STORE (JUNCTION WITH KWAZULU ROAD ZM.228 AND ZM.226, CONTINUE LEFT ALONG KWAZULU ROAD ZM.226 VIA ANNIE 8798 TO THE JUNCTION WITH AN UNNUMBERED KWAZULU ROAD (DIEPSLUITEN 4270) CONTINUE LEFT ALONG THIS UNNUMBERED KWAZULU ROAD VIA DIEPSLUITEN 4270 TO DOORNKOP AND ANNADALE SCHOOL (ANNADALE 2960) RETURN FROM ANNADALE SCHOOL VIA DOORNKOP, DIEPSLUITEN 4270 TO THE JUNCTION WITH KWAZULU ROAD ZM.226 (ANNIE 8798) FROM THIS JUNCTION CONTINUE LEFT ALONG KWAZULU ROAD ZM.226 TO THE JUNCTION WITH KWAZULU ROAD ZM.226 (ANNIE 8798) FROM THIS JUNCTION CONTINUE LEFT ALONG KWAZULU ROAD ZM.226 VIA NELLIE 8853 TO KILKEEL BUS RANK (KILKEEL 9132) FROM KILKEEL BUS RANK RETURN ALONG KWAZULU ROAD ZM.228 VIA NELLIE 8853 (ZAMOKWAKHE STORE) ANNIE 8798, DOORNKOP 2963, HILL TOP 9314 INTO PROVINCIAL MAIN ROAD 38, CONTINUE ALONG PROVINCIAL MAIN ROAD 35 VIA ADENDORFF 1490 BUCCLEUGH 8712, CRONJES FLAT 7506, TRY AGAIN 8674 (OLD CAMBRIAN MINE STOP) TO THE JUNCTION WITH PROVINCIAL MAIN ROAD 35/1 AND PROVINCIAL MAIN ROAD 35/2 AND WEST STREET, CONTINUE LEFT ALONG WEST STREET TO DANNHAUSER BUS RANK. RANK.

ROUTE NO.12 FROM DANNHAUSER BUS RANK (MAGISTERIAL DISTRICT OF DANNHASUER) TO MBABANE COMBINED SCHOOL (KWAZULU) (MAGISTERIAL DISTRICT OF DANNHAUSER) AND RETURN.

ROUTE DESCRIPTION:
FROM DANNHAUSER BUS RANK ALONG WEST STREET TO THE JUNCTION WITH PROVINCIAL MAIN ROAD35/2 (KLIPKUIL 7995) CONTINUE RIGHT
ALONG PROVINCIAL MAIN ROAD 35/1 TO THE JUNCTION WITH PROVINCIAL MAIN ROAD 35/1 AND PROVINCIAL MAIN ROAD 35, CONTINUE LEFT ALONG
PROVINCIAL MAIN ROAD 38 VIA TRY AGAIN 8674, CRONJES FLAT 7506, BUCCLEUGH 8712 ADENDORFF 14290, HILL TOP 9312 INTO KWAZULU ROAD
ZM. 228, CONTINUE ALONG KWAZULU ROAD ZM. 228 VIA DOORNKOP 2963, ZULU STOP (ANNIE 8798) ZAMOKWAKHE STORE (ANNIE 8798) DUMAKUDE
RESTAURANT (KILKEEL 9132) FROM DUMAKUDE RESTAURANT CONTINUE LEFT ALONG UNNUMBERED KWAZULU ROAD THROUGH THE MBABANE
RIVER AND CONTINUE ALONG THE SAME UNNUMBERED KWAZULU ROAD VIA DRAGAN NO8844, UITKYK, DRAGAN 8844 (KHUBEKA'S KRAAL ZENZELE
TRADING STORE NEXT TO THE MBABANE COMBINED SCHOOL AND RETURN ALONG THE SAME ROUTE.

FROM OSIZWENI TOWNSHIP (MAGISTERIAL DISTRICT OF NEWCASTLE) VIA MADADENI TOWNSHIP, NEWCASTLE, SOWETO (MAGISTERIAL DISTRICT OF JOHANNESBURG) TO BELLE OMBRE BUS RANK, PRETORIA (MAGISTERIAL DISTRICT OF PRETORIA) AND RETURN.

ROUTE DESCRIPTION:

FORWARD JOURNEY: FROM OSIZWENI TOWNSHIP (MAGISTERIAL DISTRICT OF NEWCASTLE) ALONG UNNUMBERED ROAD TO483, TURN LEFT ALONG ROAD 483, TURN LEFT



LGKZNG08-2022-MAY

REGION: ALL

ALONG ZM.227 INTO MADADENI VIA SECTIONS: 1: 2: 3: 4; 5 & 6 AND RETURN TO ROAD 483, TURN RIGHT ALONG ROAD 483, TURN RIGHT ALONG ROAD 410, LEFT INTO ALBERT WESSELS DRIVE, RIGHT INTO FARADAY STREET, RIGHT INTO HARDWICK STREET, LEFT INTO MURCHISON STREET, RIGHT INTO VOORTREKKER STREET, RIGHT INTO TERMINUS STREET TO THE NEWCASTLE BUS TERMINUS, RETURN ALONG TERMINUS STREET, TURN LEFT INTO VOORTREKKER STREET, LEFT INTO WISCHISON STREET, LEFT INTO TO VOLKRUST ROAD INTO AND ALONG 83 INTO AND ALONG 83 INTO AND ALONG N3, LEFT ALONG N17, LEFT ALONG N12, RIGHT ALONG N1, TO ACCESS ROAD INTO SOWETO TO AUTHORISED BUS RANK, RETURN ALONG THE SAME ACCESS ROAD AND PROCEED TO PRÉTORIA VIA N12, M1, N1, INTO AND ALONG F28 INTO AND ALONG POTGIETER STRÉET PRETORIA TO BELLE OMBRE BUS STATION.

RETURN JOURNEY:

FROM BELLE OMBRE BUS RANK PROCEED ALONG BOOM STREET, RIGHT INTO SCHUBART STREET, LEFT INTO POTGIETER STREET, INTO AND ALONG R28 INTO AND ALONG N1 AND CONTINUE ALONG FORWARD JOURNEY IN REVERSE.

ALTERNATIVELY FOLLOW PRESCRIBED ROUTE AS DETERMINED BY RELEVANT LOCAL AUTHORITIES

SUBJECT TO THE CONDITION THAT ON THE FORWARD JOURNEY NO PASSENGERS SHOULD BE PICKED UP AFTER ENTERING THE MAGISTERIAL DISTRICT OF ALBERTON AND ON THE RETURN JOURNEY NO PASSENGERS SHOULD BE SET DOWN BEFORE LEAVING THE MAGISTERIAL DISTRICT OF

FROM NGISANA AT JUNCTION ROAD272 AND D.114, MAGISTERIAL DISTRICT OF DUNDEE TO SOWETO TOWNSHIP, MAGISTERIAL DISTRICT OF JOHANNESBURG AND RETURN.

POLITE DESCRIPTION

ROUTE DESCRIPTION:
FROM NGISANA AT JUNCTION ROAD272 AND D.114, MAGISTERIAL DISTRICT OF DUNDEE, PROCEED ALONG D114 RIGHT ALONG D280, RIGHT ALONG 38
INTO AND ALONG ZM228, LEFT ALONG ZM226, LEFT ALONG ZM228, LEFT ALONG ROAD 483, TURN RIGHT ALONG ZN227 INTO MADADENI VIA
SECTIONS 1, 2, 3, 4, 5 & 6 AND RETURN TO ROAD 433, TURN RIGHT ALONG ROAD 483 TURN RIGHT ALONG ROAD 410 FARADAY STREET, RIGHT INTO
HARDWICK STREET, LEFT INTO MURCHISON STREET, RIGHT INTO VOORTREKKER STREET, RIGHT INTO TERMINUS STREET TO THE NEWCASTLE BUS
TERMINUS, RETURN ALONG TERMINUS STREET, TURN LEFT INTO VOORTREKKER STREET, LEFT INTO MURCHISON STREET, LEFT INTO HARDWICK
STREET, RIGHT INTO VOLKSRUST ROAD INTO AND ALONG ROAD R23 INTO AND ALONG ROAD R23 INTO AND ALONG ROAD R3, LEFT ALONG N.12 RIGHT
ALONG N.1 TO ACCESS ROAD INTO SOWETO TO AUTHORISED BUS RANK AND RETURN ALONG THE SAME ROUTE.

(ALTERNATIVELY FOLLOW ROUTE PRESCRIBED BY RELEVANT LOCAL AUTHORITIES)

ROUTE NO 15

PERSONS AND THEIR PERSONAL EFFECTS:

FROM: DANNHAUSER BUS RANK (MAGISTERIAL DISTRICT OF DANNHAUSER) TO SOWETO TOWNSHIP (MAGISTERIAL DISTRICT OF JOHANNESBURG)

ROUTE DESCRIPTION

ROUTE DESCRIPTION:
FORM DANNHAUSER BUS RANK, MAGISTERIAL DISTRICT OF DANNHAUSER, PROCEED ALONG WEST STREET, TURN RIGHT ALONG ROAD35 LEFT
ALONG ROAD 38, INTO AND ALONG ZM228 TO JUNCTION WITH ZM.226, TUNR RIGHT AND PROCEED ALONG UNNUMBERED/UNNAMED ROAD TO
AUTHORISED OSIZWENI BUS RANK (TOP RANK) CONTINUE ALONG UNNUMBERED/UNNAMED ROAD TO 483, TURN LEFT ALONG ROAD 483 TURN LEFT
ALONG ZM.227 INTO MADADENI VIA SECTIONS: 1, 2, 3, 4, 5 & 6 AND RETURN TO ADD 483, TURN RIGHT ALONG ROAD 483 TURN RIGHT ALONG ROAD
410, LEFT INTO ALBERT WESSELS DRIVE, RIGHT INTO FARADAY STREET, RIGHT INTO HARDWICK STREET, LEFT INTO MUSRCHISON STREET, RIGHT
INTO VOORTREKKER STREET, RIGHT INTO TERMINUS STREET TO THE NEWCASTLE BUS TERMINUS, RETURN ALONG TERMINUS STREET, TURN LEFT
INTO VOORTREKKER STREET, LEFT INTO MURCHISON STREET, LEFT INTO HARDWICK STREET, RIGHT INTO VOLSRUST ROAD INTO AND ALONG 23
INTO AND ALONG N3, LEFT INTO HEIDELBURG ROAD (R103) ALRODE, LEFT INTO VEREENIGING ROAD, RIGHT INTO POTGIETER STREET, LEFT INTO
BOSWORTH STREET PROCEEDING INTO AND ALONG ACCESS ROAD TO NATALSPRUIT HOSPITAL, RETURN ALONG THE SAME ROUTE TO JUNCTION
WITH N3, TURN LEFT ALONG N3 (DENVER HOSTEL) LEFT ALONG N17 LEFT ALONG N12, RIGHT ALONG N11 TO ACCESS ROAD INTO SOWETO TO
AUTHORISED BUS RANK AND RETURN ALONG THE SAME ROUTE.

ALTERNATIVELY FOLLOW ROUTE PRESCRIBED BY RELEVANT LOCAL AUTHORITIES

ROUTE NO 16

PERSONS AND THEIR PERSONAL EFFECTS:

FROM: DANNHASUER BUS RANK, MAGISTERIAL DISTRICT OF DANNHAUSER, PROCEED ALONG WEST STREET, TURN RIGHT ALONG ROAD35 LEFT ALONG ROAD 38, INTO AND ALONG ZM228 TO JUNCTION WITH ZM.226 TURN RIGHT AND PROCEED ALONG UNNUMBERED/UNNAMED ROAD TO AUTHORISED OSIZWENI BUS RANK (TOP RANK) CONTINUE ALONG UNNUMBERED/UUNAMED ROAD TO ROAD 483, TURN LEFT ALONG ROAD 483 TURN LEFT ALONG ROAD 483 TURN RIGHT INTO ALBERT WESSELS DRIVE, RIGHT INTO FARADAY STREET, RIGHT INTO HARDWICK STREET, LEFT INTO MURCHISON STREET, RIGHT INTO HORDWICK STREET, LEFT INTO MURCHISON STREET, LEFT INTO NEWCASTLE BUS TERMINUS RETURN ALONG TERMINSU STREET, TURN LEFT INTO VOORTREKKER STREET, LEFT INTO MURCHISON STREET, LEFT INTO HARDWICK STREET, RIGHT INTO VOLKSRUST ROAD, INTO AND ALONG R23 INTO AND ALONG N3, LEFT INTO HEIDELBURG ROAD (ROAD 103) ALRODE, LEFT INTO VEREENIGING ROAD, RIGHT INTO POTGIETER STREET, LEFT INTO BOSWORTH STREET PROCEEDING INTO AND ALONG ACCESS ROAD TO NATALSPRUIT HOSPITAL RETURN ALONG THE SAME ROUTE TO JUNCTION WITH N3 TURN LEFT ALONG N3 (DENVER HOSTEL) LEFT ALONG N17, LEFT ALONG N12, RIGHT ALONG N11 TO ACCESS ROAD INTO SOWETO TO AUTHORISED BUS RANK AND RETURN ALONG THE SAME ROUTE.

ALTERNATIVELY FOLLOW ROUTE PRESCRIBED BY RELEVANT LOCAL AUTHORITIES.

ROUTE NO.17

PERSONS AND THEI EPRSONAL EFFECTS:

FROM: NEWCASTLE BUS TERMINUS MAGISTERIAL DISTRICT OF NEWCASTLE TO LENASIA AND RETURN

FROM NEWCASTLE BUS TERMINUS, MAGISTERIAL DISTRICT OF NEWCASTLE PROCEED ALONG TERMINUS STREET, VOORTREKKER STREET MURCHISON STREET, HARDWICK STREET, VOLKSRUST ROAD, ROUTE 123, N3, M2 (WEST) LOVEDAY OFF-RAMP, TRUMP STREET, WEST STREET, COMMISIONER STREET, MARKET STREET, MAIN ROAD INTO ORIENTAL PLAZA (FORDSBURG) RETURN ALONG MAIN STREET, MARKET STREET, WEST STREET, BOOYSEND ROAD M1, N1, R29 (MAROKA BYPASS) P554 TO LENASIA VIA ROUTES AND TO TERMINAL POINT AS PRESCRIBED BY THE RELEVANT LOCAL AUTHORITY AND RETURN ALONG THE SAME ROUTE.

(I) SHOULD THE ABOVE ROUTE DESCRIPTION AT ANY TIME NOT COMPLY WITH STATUTORY, TRAFFIC OR OTHER REQUIREMENTS A ROUTE AS CLOSE BETWEEN THERETO AS IS PRACTICALLY POSSIBLE AND WHICH IS APPROVED BY RELEVANT LOCAL AUTHORITIES WILL BE FOLLOWED.



LGKZNG08-2022-MAY

REGION: ALL

(II) PERSONS ARE TO BE CONVEYED ON A BUS WITH A CARRYING CAPACITY OF NOT LESS THAN60 PERSONS.

ROUTE NO.18

PERSONS AND THEIR PERSONAL EFFECTS:

FROM: DANNHAUSER BUS RANK (MAGISTERIAL DISTRICT OF DANNHAUSER) TO PALM SPRING EVATON (MAGISTERIAL DISTRICT OF VANDERBYPARK)

FROM DANNHAUSER BUS RANK, MAGISTERIAL DISTRICT OF DANNHAUSER, PROCEED ALONG WEST STREET, TURN RIGHT ALONG ROAD35 LEFT AND RETURN ALONG THE SAME ROUTE

ROUTE NO.19

PERSONS AND THEIR PERSONAL EFFECTS:

FROM: OSIZWENI TOWNSHIP (MAGISTERIAL DISTRICT OF NEWCASTLE) TO SOWETO TOWNSHIP (MAGISTERIAL DISTRICT OF JOHANNESBURG) AND

ROUTE DESCRIPTION

FROM OSIZWENI TOWNSHIP (MAGISTERIAL DISTRICT OF NEWCASTLE) ALONG UNNUMBERED ROAD TO ROAD483 TURN LEFT ALONG ROAD 483, TURN LEFT ALONG ROAD 483, TURN LEFT ALONG ZM 227 INTO MADADENI VIA SECTIONS: 1, 2, 3, 4, 5 & 6 AND RETURN TO ROAD 483, TURN RIGHT ALONG ROAD 483, TURN RIGHT ALONG ROAD 483, TURN RIGHT ALONG ROAD 480, TURN RIGHT ALONG ROAD 480, TURN RIGHT ALONG ROAD 480, TURN RIGHT WESSELS DRIVE, RIGHT INTO FARADAY STREET, RIGHT INTO HARDWICK STREET, LEFT INTO MURCHISON STREET, ROAD 410 LEFT INTO ALBERT WESSELS DRIVE, RIGHT INTO FARADAY STREET, RIGHT INTO HARDWICK STREET, LEFT INTO MURCHISON STREET, RIGHT INTO VOORTREKKER STREET, RIGHT INTO THE NEWCASTLE BUS TERMINUS, RETURN ALONG TERMINUS STREET TURN LEFT INTO VOORTREKKER STREET, LEFT INTO MURCHISON STREET, LEFT INTO HARDWICK STREET, RIGHT INTO VOLKSRUST ROAD INTO AND ALONG R23 INTO AND ALONG N3 LEFT INTO HEIDELBERG ROAD (R103) (ALRODE) LEFT INTO VEREENIGING, RIGHT INTO POTGIETER STREET, LEFT INTO BOSWORTH STREET PROCEEDING INTO AND ALONG ACCESS ROAD TO NATLSPRUIT HOSPITAL RETURN ALONG THE SAME ROUTE TO JUNCTION WITH N3 TURN LEFT ALONG N3 AUTHORISED BUS RANK AND RETURN ALONG THE SAME ROUTE.

ALTERNATIVELY: FOLLOW ROUTE PRESCRIBED BY RELEVANT LOCAL AUTHORITIES

SUBJECT TO THE CONDITION THAT ON THE FORWARD JOURNEY NO PERSONS SHOULD BE PICKED UP AFTER SET DOWN BEFORE LEAVING THE MAGISTERIAL DISTRICT OF ALBERTON.

FROM: DANNHAUSER BUS RANK (MAGISTERIAL DISTRICT OF DANNHAUSER) TO SOWETO (MAGISTERIAL DISTRICT OF GAUTENG) AND RETURN.

FROM DANNHAUSER BUS RANK, MAGISTERIAL DISTRICT OF DANNHAUSER, PROCEED ALONG WEST STREET, TURN RIGHT ALONG ROAD35, LEFT ROM DANNHAUSER BUS RANK, MAGISTERIAL DISTRICT OF DANNHAUSER, PROCEED ALONG WEST STREET, TURN RIGHT ALONG ROAD36, LEFT ALONG ROAD 38 INTO AND ALONG ZM228 TO THE JUNCTION WITH ZM226 TURN RIGHT AND PROCEED ALONG UNNUMBERED/UNNAMED ROAD TO AUTHORISED OSIZWENI BUS RANK (TOP RANK) CONTINUE ALONG UNNUMBERED/UNNAMED ROAD TO ROAD 483 TURN LEFT ALONG ROAD 483 TURN LEFT ALONG ZM227 INTO MADADENI VIA SECTIONS 1, 2, 3, 4, 5 & 6 AND RETURN TO ROAD 483, TURN RIGHT ALONG ROAD 410 LEFT INTO ALBERT WESSELS DRIVE, RIGHT INTO FARADAY STREET RIGHT INTO HARDWICK STREET, LEFT INTO MURCHISON STREET, RIGHT INTO VOORTREKKER STREET, RIGHT INTO TERMINUS STREET TO THE NEWCASTLE BUS TERMINUSRETURN ALONG TERMINUS STREET, TURN LEFT INTO VOORTREKKER STREET, LEFT INTO HARDWICK STREET, RIGHT INTO VOUSKSRUST ROAD, LEFT ALONG ROAD211 (R34) RIGHT INTO MEMEL ALONG SEUFEES STREET, TURN LEFT INTO MEMEL TOWNSHIP BUS STOP, FOOM MEMEL TOWNSHIP BUS STOP TRAVEL ALONG SEUFEES STREET TURN RIGHT INTO BENEFES STREET TURN RIGHT INTO BUS STOP TRAVEL ALONG SEUFEES STREET TURN RIGHT LINTO MURCHISCH MEMBEL TOWNSHIP, LEFT INTO CHURCH STREET, RIGHT INTO CILIERS STREET, LEFT INTO BRAKLEGGTE STREET, TRAVEL ALONG SCOAD R34, RIGHT ALONG ROAD R34, RIGHT RICH RAMADALIHLE TOWNSHIP, LEFT INTO CHURCH STREET, RICHT INTO M36 (VOSLOORUS) BARRY MARAIS ROAD TURN LEFT INTO CHURCH STREET RICHT INTO M36 (VOSLOORUS) BARRY MARAIS ROAD TURN LEFT INTO R103 (KLIPRIVER) PROCEED ALONG KLIPRIVER TOWARDS ALBERTON TURN LEFT INTO M36 (BARRY MARAIS ROAD) TURN LEFT INTO R103 (ALBERTON) KEEP LEFT AT Y JUNCTION PROCECED TO 4 WAY INTERSECTION TURN LEFT INTO M37 (KATHLEHONG) TURN RIGHT LEFT INTO NO M37 (KATHLEHONG) TURN RIGHT TO TURN RIGHT LEFT INTO M37 (KATHLEHONG) TURN RIGHT LEFT INTO R103 (ALBERTON) KEEP LEFT AT Y-JUNCTION PROCEED ALONG R03 TO ALBERTON TURN LEFT INTO M37 (KATHLEHONG) TURN RIGHT INTO MASIKANE STREET, TURN RIGHT INTO MOCHACHOS PARKING, TURN LEFT INTO MASAKANE STREET, TURN LEFT INTO R03 (ALBERTON) LEFT INTO R103 (ALBERTON) HEIDELBERG ROAD – TURN RIGHT INTO N3 TURN LEFT ALONG N3 INTO (DENVER HOSTEL) LEFT ALONG N17, LEFT ALONG N12, RIGHT ALONG N11 TO ACCESS ROAD INTO SOWETO TO AUTHORISED BUS RANK AND RETURN ALONG THE SAME ROUTE.

CONVEYANCE OF A PARTY OF SCHOALRS OR STUDENTS FROM ANY EDUCATIONAL INSTITUTION OR BOY SCOUTS, VOORTREKKERS OR MEMBERS OF ANY SIMILAR ORGANISATION TRAVELLING TOGETHER OR ATTENDING A CAMP, PICNIC OR OTHER GATHERING OR A PARTY VISITING ANY PLACE FOR

I) ATTENDING ANY RELIGIOUS GATHERING OR A WEDDING OR A FUNERAL OR;

II) TAKING PART IN A PICNIC, CONCERT OR OTHER FORM OF AMUSEMENT OR; III) JOINTLY TAKING PART IN OR ATTENDING ANY COMPETITION OR GAME, PROVIDED THAT THE SAME PASSENGERS CONVEYED ON THE FORWARD JOURNEY BE CONVEYED BACK TO THE EMBARKATION POINT AND PROVIDED FURTHER THAT NO INTERMEDIATE PASSENGERS BE PICKED UP OR SE

DOWN EN ROUTE: DOWN EN ROUTE;
THE CONVEYANCE OF PERSONS WHO HAVE ORGANISED THEMSELVES AS A GROUP AND THEIR PERSONAL EFFECTS FROM POINTS WITHIN THE REPUBLIC OF SOUTH AFRICA TO POINTS WITHIN THE REPUBLIC OF SOUTH AFRICA AND RETURN. CONVEYANCE OF A PARTY OF SCHOLARS OR STUDENTS FROM ANY EDUCATIONAL INSTITUTION OR BOY SCOUTS, VOORTREKKERS OR MEMBERS OF ANY SIMILAR ORGANISATIONS, TRAVELLING TOGETHER OR ATTENDING A CAMP, PICNIC OR OTHER GATHERING OR A PARTY VISITING ANY PLACE FOR THE PURPOSE OF:

(I) ATTENDING ANY RELIGIOUS GATHERING—OR A WEDDING OR A FUNERAL; OR
(II) TAKING PART IN A PICNIC, CONCERT OR OTHER FORM OF AMUSEMENTS; OR
(II) JOINTLY TAKING PART IN OR ATTENDING ANY COMPETITION OR GAME;
PROVIDED THAT THE SAME PASSENGERS CONVEYED ON THE FORWARD JOURNEY BE CONVEYED BACK TO THE EMBARKATION POINT AND PROVIDED FURTHER THAT NO INTERMEDIATE PASSENGERS BE PICKED UP OR SET DOWN EN ROUTE.



LGKZNG08-2022-MAY

REGION: ALL

Application Number: APP0140445

Applicant: NA MDLALOSE 3) ID NO. 6601160618087
Association: NOT AVAILABLE

Existing Licence Holder: NOT APPLICABLE **ID NO.** NOT APPLICABLE 5)

Type of application: NEW OPERATING LICENCE

Vehicle Type: MINIBUS

Region: UTHUKELA 11)

2) Gazette Number: LGKZNG08-2022-MAY

4) **Applicant Address:** PO BOX 4184 EMONDLO

Existing Licence Holder Address: NOT APPLICABLE 6)

Operating Licence Number: NOTAVAILABLE 8)

1 X 14 (SEATED) + 0 (STANDING) 10)

12.1 KZPRERC2867737

KZPRERC2867737 SCHOLARS AND THEIR PERSONAL EFFECTS:
A1064 NGWANE STREET, EMONDLO TO SLINDEKAHLE PRIMARY SCHOOL
STARTING POINT: 4064 NGWANE STREET, EMONDLO TURN LEFT AND JOIN MKHUMBANE AREA AND TAKES CHILDREN KWAJIYANE AND GO STRAIGHT
TO TAKE 2 CHILDREN KWAMAGAGULA AND TURN RIGHT GO STRAIGHT, NEXT TO ROBOT STORE AND TAKES CHILD KWAZULU, I TURN RIGHT TO JOIN
GOBINSIMBI STREET TO TAKE 2 CHILDREN AT HOUSE NO 404 AND TURN RIGHT TO THE SECOND AVENUE DRIVE TO KHETHELIHLE PRIMARY SCHOOL
TO DROP-OFF 8 CHILDREN THEN, I TURN LEFT TO NYANDA STREET TO PICK-UP2 CHILDREN AT HOUSE NO 569 FROM NYANDA, I TURN LEFT TO JOIN
THE THIRD AVENUE AND GO STRAIGHT THEN TURN RIGHT TO JOIN GOBINSIMBI STREET, NEXT TO MONDLO POLICE STATION TURN RIGHT TO PICK-US
3 CHILDREN AT 863 AND TAKE 2 CHILDREN AT 831, I TURN LEFT GO STRAIGHT TO DROP-OFF 7 CHILDREN AT SLINDEKAHLE PRIMARY SCHOOL, IN THE
AFTERNOON I DRIVE SAME ROUTE TO DROP THEM OFF AT THE DESTINATIONS



LGKZNG08-2022-MAY

REGION: ALL

Application Number: APP0140449

Applicant: ME LANGA 3) ID NO. 5403025569089 Association: NOT AVAILABLE

Existing Licence Holder: NOT APPLICABLE **ID NO.** NOT APPLICABLE 5)

Type of application: NEW OPERATING LICENCE

Vehicle Type: MINIBUS

Region: UTHUKELA 11)

2) Gazette Number: LGKZNG08-2022-MAY

Applicant Address: 4) P.O BOX 1812 EMONDLO

Existing Licence Holder Address: NOT APPLICABLE 6)

Operating Licence Number: NOTAVAILABLE 8)

1 X 15 (SEATED) + 0 (STANDING) 10)

KZPRERC2867688 - SCHOLARS AND THEIR PERSONAL EFFECTS:
BLOCK D EMADRESINI AREA, MONDLO TO KHETHELIHLE PRIMARY SCHOOL
FROM HOME BLOCK D EMADRESINI AREA, MONDLO GO STRAIGHT AT NONKOSI HOME I TAKE1 CHILD TURN BACK GO STRAIGHT AT KWANONKOSI
HOUSE TO TAKE2 CHILDREN THEN TURN LEFT AND GO STRAIGHT TO KHOKHOBA ROAD AT NTSHANGASE HOUSE I TAKE7 CHILDREN AND GO
STRAIGHT AT EDIPHINI I THEN TAKE4 CHILDREN AND TURN RIGHT AT KWADUBE HOUSE I TAKE1 CHILD GO STRAIGHT TO KHETHELIHLE PRIMARY
SCHOOL I DROP-OFF ALL CHILDREN AND GO BACK HOME, AT13H30 I USE THE SAME ROUTE TO TAKE THEM BACK TO THEIR HOMES. 12.1



LGKZNG08-2022-MAY

REGION: ALL

Gazette Number: LGKZNG08-2022-MAY

Existing Licence Holder Address: NOT APPLICABLE

Operating Licence Number: LGKZN0303000590

Application Number: APP0140456

Applicant: ZA MBATHA 3)

ID NO. 8112251126087 Association: KLIPRIVER TAXI ASSOCIATION

5)

Type of application: NEW OPERATING LICENCE 7)

Vehicle Type: MINIBUS 9) Region: UTHUKELA

Existing Licence Holder: NOT APPLICABLE **ID NO.** NOT APPLICABLE

8)

2)

4)

6)

1 X 15 (SEATED) + 0 (STANDING) 10)

Applicant Address:

3370

8418 LAUREL STREET LADYSMITH KWAZULU-NATAL

2202DI2202DH00051075 - STEADVILLE TO LADYSMITH / LYELL STREET TAXI RANK 12.1

INBOUND.

11)

FROM STEADVILLE TAXI RANK AT MADIBA STREET, JOIN CEMETRY ROAD, TURN LEFT TO ILIING ROAD, OFF AND LOAD PASSENGERS, TURN RIGHT TO ALFRED STREET, TURN LEFT TO CRAWSHAW ROAD, JOIN LYELL STREET, TURN LEFT TO LYELL STREET TAXI RANK.

FROM LYELL STREET TAXI RANK, TURN LEFT TO QUEEN STREET, TURN RIGHT TO LYELL STREET, JOIN CRAWSHAW ROAD, TURN RIGHT TO ALFRED STREET, TURN LEFT TO ILLING ROAD, OFF LOAD AND LOAD PASSENGERS, TURN RIGHT TO CEMETERY ROAD, JOIN MADIBA ROAD AT STEADVILLE



LGKZNG08-2022-MAY

REGION: ALL

Application Number: APP0140464

Applicant: E ZUNGU 3) ID NO. 6204050285081 Association: NOT AVAILABLE

Existing Licence Holder: NOT APPLICABLE **ID NO.** NOT APPLICABLE 5)

Type of application: NEW OPERATING LICENCE

Vehicle Type: MINIBUS

Region: UTHUKELA 11)

2) Gazette Number: LGKZNG08-2022-MAY

Applicant Address: 4) PO BOX 1723 EMONDLO

Existing Licence Holder Address: NOT APPLICABLE 6)

Operating Licence Number: NOTAVAILABLE 8)

1 X 6 (SEATED) + 0 (STANDING) 10)

KZPRERC2867639 - SCHOLARS AND THEIR PERSONAL EFFECTS:
BLOCK D3450 EMONDLO TO SLINDEKAHLE PRIMARY SCHOOL
FROM HOME BLOCK D3450 EMONDLO AND GO STRAIGHT AND TAKE A LEFT TURN TO TAKES CHILDREN AT KWANKOSI THEN TURN RIGHT AND GO
STRAIGHT TO TAKE2 CHILDREN AT KWAZULU HOUSE AND GO STRAIGHT TO TAKE1 CHILD AT KWANDWANDWE HOUSE I CARRY ON STRAIGHT TO
JOIN GOBINSIMBI STREET AFTER THAT I CARRY ON STRAIGHT AND TURN RIGHT TO SLINDEKAHLE PRIMARY SCHOOL TO DROP-OFF ALL CHILDREN
AND AT 13H30 I USE THE SAME ROUTE TO TAKE THEM BACK TO THEIR RESPECTIVE HOMES. 12.1



12.7

GAZETTE

LGKZNG08-2022-MAY

REGION: ALL

	Flovilice of Rwazulu-Natal		
1)	Application Number: APP0140469	2)	Gazette Number: LGKZNG08-2022-MAY
3)	Applicant: N KHANYEZA ID NO. 5008020663082 Association: NQETHO TAXI OWNERS ASSOCIATION	4)	Applicant Address: 030756 VIKA ROAD KWANGCOLOSI HILLCREST 3610
5)	Existing Licence Holder: SM KHANYEZA ID NO. 4706055635088	6)	Existing Licence Holder Address: P O BOX 3409 HILLCREST KWAZULU NATAL
			3409
7)	Type of application: RENEWAL AND DECEASED TRANSFER	8)	Operating Licence Number: LGKZN1503001015
9)	Vehicle Type: MINIBUS	10)	1 X 15 (SEATED) + 0 (STANDING)
11)	Region: DURBAN WEST		
12.1	2206RK2206RK00052162 - TWIN TO PINETOWN.		
	FROM TWIN ROAD BECOMING FISCHER ROAD, THEN TURN RIGHT TO INANDA ROAD TOWARDS HILLCREST TAXI RANK AND DROP, TURN LEFT TO RO3 OLD MAIN ROAD, LEFT INTO M13 PASS EMBERTON, GILLITS, MAYTIME, KLOOF, LEFT INTO OLD MAIN ROAD, TURN RIGHT TO ANDERSON ROAD TAXI RANK PINETOWN AND RETURN ALONG THE SAME ROUTE IN REVERSE.		
12.2	2206RK2206RK00052163 - KWANGCOLOSI TO DURBAN		
	FROM NGWELE ROAD TAXI RANK BECOMING FISHER ROAD, THEN TURN RIGHT TO INANDA ROAD TOWARDS HILLCREST TAXI RANK AND DROP, TUR LEFT TO R103 OLD MAIN ROAD, LEFT INTO M13, LEFT INTO N3, LEFT INTO SPINE ROAD, DROP OFF ONLY AT CALTEX GARAGE OPPOSITE PAVILLION SHOPPING CENTRE, BACK INTO N3, LEFT INTO BEREA ROAD NORTH, INTO OLD DUTCH ROAD DROP AND PICK UP, AND RETURN ALONG THE SAME ROUTE IN RESERVE.		
	CONDITION/RESTRICTION:-RANK PERMITS FOR THE ABOVE ROUTE TO	BE SUBMITT	TED BY EACH MEMBER.
12.3	2206RK2206RK00052164 - KWANGCOLOSI/NQETHO TO DURBAN. FROM NGWELE ROAD TAXI RANK BECOMING FISCHER ROAD, THEN TURN RIGHT TO INANDA ROAD TOWARDS HILLCREST TAXI RANK AND DROP, TURN LEFT TO R103 OLD MAIN LEFT INTO M13, LEFT INTO N3, LEFT INTO SPINE ROAD, DROP OFF ONLY AT CALTEX GARAGE OPPOSITE PAVILLION SHOPPING CENTRE, BACK INTO N3, LEFT INTO BEREA ROAD NORTH, INTO OLD DUTCH ROAD, DROP AND PICK UP, AND RETURN ALONG THE SAME ROUTE IN RESERVE. CONDITION/RESTRICTION:-RANK PERMITS FOR THE ABOVE ROUTE TO BE SUBMITTED BY EACH MEMBER.		
12.4	21004R2206RK00049725 - KWANGCOLISI/NQETHO TO PINETOWN		
	FROM NGWELE ROAD BECOMING FISCHER ROAD, THEN TURN RIGHT R103 OLD MAIN ROAD, LEFT INTO M13 PASS EMBERTON, GILLITTS, MATAXI RANK PINETOWN AND RETURN ALONG THE SAME ROUTE IN REVI	YTIME, KLOC	
12.5	2206RK2206RK00052165 - KWANGCOLISI/NQETHO TO DURRBAN VIA INA	ANDA	
	FROM NGWELE ROAD TAXI RANK, INTO P259,RIGHT INTO P100,RIGHT INTO P93,LEFT INTO P93/M25,INTO NORTH COAST, JOINING UMGENI ROAI OLD DUTCH ROAD, DROP AND PICK UP, AND RETURN ALONG THE SAME ROUTE IN REVERSE		
12.6	2206NE22068T10052784 - HILLCREST TO PIETERMARITZBURG		
	FROM HILLCREST TAXI RANK TURN TO N3 R103 TO LEFT MPUMALANG/ CATORIDGE TURN TO N3 TO PIETERMARITZBURG AND RETURN.	A ROAD THEN	N TURN RIGHT INCHANGA ROAD TO JOIN OLD MAIN REDMOR

FROM NGWELE ROAD BECOMING FISHER ROAD, TURN RIGHT INTO BRAKENHILL ROAD PICK AND DROP, TURN RIGHT AGAIN INTO INANDA ROAD TO WATERFALL TAXI RANK ON INANDA ROAD, DROP AND PICK UP, AND RETURN ALONG THE SAME ROUTE IN REVERSE.

3)



GAZETTE

LGKZNG08-2022-MAY

REGION: ALL

Application Number: APP0140474

Applicant: S NAIDOO ID NO. 7002165170084

Association: PHOENIX TAXI ASSOCIATION

Existing Licence Holder: K GOVENDER 5)

ID NO. 5303295122082

Vehicle Type: MINIBUS

Type of application: NORMAL TRANSFER

Region: GREATER NORTH 11)

Gazette Number: LGKZNG08-2022-MAY 2)

4) **Applicant Address:** 26 OLIVER LEESE ROAD QUEENSBURGH

Existing Licence Holder Address: 6) 3 CAIRWOOD PLACE WOODVIEW

PHOENIX

Operating Licence Number: LGKZN1403002333 8)

10) 1 X 15 (SEATED) + 0 (STANDING)

12.1

KZPRERC2759398 - PHOENIX INNER CIRCLE ROUTE UNIT 1 – UNIT 13
FROM PHOENIX TAXI RANK NO.86 INTO PANDORA ROAD, PICK UP PASSENGERS, LEFT TO LONGCROFT ROAD, PICK UP PASSENGERS, RIGHT TO PHOENIX HIGHWAY, PICK UP PASSENGERS, RIGHT TO LONG BURY, PICK UP PASSENGERS, CROSS PHOENIX HIGHWAY TO LENHAM DRIVE PICK UP PASSENGERS, LEFT TO FERNHAM DRIE, PICK UP PASSENGERS INTO INDUSTRIAL PARK DRIVE PICK UP PASSENGERS LEFT TO HUNSLET DRIVE PICK UP PASSENGERS, RIGHT TO ABERDARE DRIVE PICK UP PASSENGERS RIGHT TO PHOENIX HIGHWAY, PICK UP PASSENGERS TO HILLHEAD DRIVE RIGHT TO WHITE HOUSE AND RETURN TO PHOENIX ON THE SAME ROUTE

12.2

KZPRERC2759447 - INNER CIRCLE UNIT 1, 2, 3, 4, 7 AND 8
FROM PHOEMIX TAXI RANK NO.86, LEFT TO LONGCROFT PICK UP PASSENGERS, RIGHT TO PHOENIX HIGHWAY PICK UP PASSENGERS, RIGHT TO RIDGECRORT DRIVE PICK UP PASSENGERS, RIGHT TO LONGBURRY DRIVE PICK UP PASSENGERS, LEFT TO CROFTBURY DRIVE PICK UP PASSENGERS, RIGHT TO LONGBURRY DRIVE PICK UP PASSENGERS, LEFT TO CROFTBURY DRIVE PICK UP PASSENGERS, RIGHT TO WHITE HOUSE SHOPPING CENTRE. FROM WHITE HOUSE SHOPPING CENTRE INTO R103 LEFT INTO PHOENIX HIGHWAY, LEFT TO GREENBURY DRIVE, LEFT TO DALEVIEW DRIVE, LEFT TO STONEBRIDGE DRIVE, LEFT TO RISEGATE DRIVE, LEFT TO STONEBRIDGE DRIVE AGAIN, RIGHT TO GREENBURY DRIVE, LEFT TO TOWER ROAD, LEFT TO CARDINAL ROAD, RIGHT TO CARDINAL ROAD. STONEBRIDGE DRIVE, LEFT TO ACARA STREET, LEFT TO STONEBRIDGE DRIVE, LEFT TO PHOENIX HIGHWAY, RIGHT TO PANDORA INTO PHOENIX

12.3

KZPRERC2759496 - INNER CIRCLE UNIT 1, 2, 3, 4, 5, 6, 7, 8, 9, 10, 11, 12 AND 13
FROM PHOENIX TAXI RANK NO. 86 TO PANDORA ROAD, RIGHT TO LONGCROFT PICK UP PASSENGERS, RIGHT TO LONGBURY DRIVE PICK UP
PASSENGERS, INTO LENHAM DRIVE PICK UP PASSENGERS, LEFT TO WHETSTONE DRIVE, PICK UP PASSENGERS, LEFT TO BROOKSTONE DRIVE PICK
UP PASSENGERS AND RETURN AT THE CLINIC, PICK UP PASSENGERS, LEFT TO FENHAM DRIVE PICK UP PASSENGERS, LEFT TO PHOENIX
INDUTRIAL PARK PICK UP PASSENGERS RIGHT TO PHOENIX HIGHWAY PICK UP PASSENGERS LEFT TO CLAYFIELD DRIVE PICK UP PASSENGERS,
TO CRANBROOK DRIVE PICK UP PASSENGERS, RIGHT TO ROCKFORD DRIVE, LEFT TO REDBURY DRIVE, LEFT TO RUSTON PLACE PICK UP
PASSENGERS, LEFT TO PHOENIX HIGHWAY PICK UP PASSENGERS, RIGHT TO RO3 INTO WHITE HOUSE AND RETURN ON THE SAME ROUTE.

12.4

KZPRERC2759545 - INNER CIRCLE UNTI 13, 14, 15 AND 16 FROM PHOENIX PLAZA TAXI RANK NO86, RIGHT TO PANDORA STREET PICK UP PASSENGERS, RIGHT TO PHATHEON STREET PICK UP PASSENGERS, RIGHT TO J G CHAMPION DRIVE PICK UP PASSENGERS, RIGHT TO BRAISFORD AVENUE PICK UP PASSENGERS INTO TATFORD AVENUE PICK UP RIGHT TO J G CHAMPION DRIVE PICK UP PASSENGERS, RIGHT TO BRAISFORD AVENUE PICK UP PASSENGERS INTO TATFORD AVENUE PICK UP PASSENGERS, LEFT TO RUEFORD AVENUE PICK UP PASSENGERS, RIGHT TO LENHAM DRIVE PICK UP PASSENGERS, RIGHT TO LENHAM DRIVE PICK UP PASSENGERS, RIGHT TO LENHAM DRIVE PICK UP PASSENGERS, RIGHT TO NEDLEN ROAD PICK UP PASSENGERS, RIGHT TO SELEEN CRESCENT PICK UP PASSENGERS RIGHT TO NEDLEN ROAD PICK UP PASSENGERS, RIGHT TO SUBJECT TO RIVE PICK UP PASSENGERS, LEFT TO RIVE PICK UP PASSENGERS, LEFT TO RUEFLEEN CRESCENT PICK UP PASSENGERS, LEFT TO RESLEEN CRESCENT PICK UP PASSENGERS, LEFT TO WESTHAM DRIVE, PICK UP PASSENGERS RIGHT TO HEVEN ROAD PICK UP PASSENGERS, LEFT TO WESTHAM DRIVE, PICK UP PASSENGERS RIGHT TO HEXHAM ROAD, PICK UP PASSENGERS, LEFT TO RIVE PICK UP PASSENGERS RIGHT TO WESTHAM ROAD, PICK UP PASSENGERS RIGHT TO RIVE PICK UP PASSENGERS RIGHT TO TOTTENHAM POAD, PICK UP PASSENGERS RIGHT TO TOTTENHAM PLACE, PICK UP PASSENGERS LEFT TO HEXHAM, LEFT TO TWICKENHAM PLACE PICK UP PASSENGERS LEFT TO LENHAM, LEFT TO WESTHAM ROAD, PICK UP PASSENGERS RIGHT TO WESTHAM ROAD PICK UP PASSENGERS LEFT TO HEXHAM, LEFT TO TWICKENHAM PLACE PICK UP PASSENGERS LEFT TO HEXHAM, LEFT TO TWICKENHAM PLACE PICK UP PASSENGERS LEFT TO HEXHAM, LEFT TO THE RIGHT TO JG CHAMPION DRIVE PICK UP PASSENGERS LEFT TO HEXHAM, LEFT TO LENHAM ROAD, PICK UP PASSENGERS RIGHT TO JG CHAMPION DRIVE PICK UP PASSENGERS LEFT TO LENHAM PICK UP PASSENGERS RIGHT TO JG CHAMPION DRIVE PICK UP PASSENGERS LEFT TO LENHAM PICK UP PASSENGERS RIGHT TO JG CHAMPION DRIVE PICK UP PASSENGERS LEFT TO LENHAM PICK UP PASSENGERS RIGHT TO JG CHAMPION DRIVE PICK UP PASSENGERS LEFT TO LENHAM PICK UP PASSENGERS RIGHT TO JG CHAMPION DRIVE PICK UP PASSENGERS LEFT TO LENHAM PICK UP PASSENGERS RIGHT TO JG CHAMPION DRIVE PICK UP PASSENGERS LEFT TO LENHAM PICK UP PASSENGERS RIGHT TO JG CHAMPION DRIVE PICK UP PASSENGERS LEFT TO LENHAM PICK UP PASSENGERS RIGHT TO JG CHAMPION DRIVE PICK UP PASSENGERS LEFT TO LENHAM PICK UP PASSENGERS RIGHT TO JG CHAMPION DRIVE PICK UP PASS PHOENIX HIGHWAY RIGHT TO PHATHEON INTO PHOENIX PLAZA TAXI RANK NO86.

KZPRERC2759594 - PALM VIEW ROUTE INNER CIRCLE UNIT 20, 21, 23 AND 25

KZPRERC2759594 - PALM VIEW ROUTE INNER CIRCLE UNIT 20, 21, 23 NOD 25 FROM PHOENIX HIGHWAY PICK UP PASSENGERS, RIGHT TO PHOENIX HIGHWAY PICK UP PASSENGERS, LEFT TO HANNAFORD DRIVE PICK UP PASSENGERS, RIGHT TO JG CHAMPION DRIVE PICK UP PASSENGERS, RIGHT TO JG CHAMPION DRIVE PICK UP PASSENGERS, LEFT TO PALMVIEW DRIVE PICK UP PASSENGERS, RIGHT TO TRENANCE PARK DRIVE PICK UP PASSENGERS, LEFT TO CENTRAL PARK DRIVE PICK UP PASSENGERS LEFT TO PALMVIEW DRIVE PICK UP PASSENGERS RIGHT TO JG CHAMPION DRIVE PICK UP PASSENGERS, LEFT TO CANEHAVEN DRIVE PICK UP PASSENGERS, LEFT TO CANEHAVEN DRIVE PICK UP PASSENGERS, LEFT TO HANNAFORD DRIVE PICK UP PASSENGERS RIGHT TO PHOENIX HIGHWAY PICK UP PASSENGERS, LEFT TO LONGCROFT, RIGHT TO PANDORA ROAD TO PHOENIX TAXI RANK NO86 IN PHOENIX PLAZA.

12.6

KZPRERC2759643 - TERRANCE MANOR ROUTE UNTI 15, 19, 20, 23 AND 24
FROM PHOENIX PLAZA RANK NO.86 PICK UP PASSENGERS, RIGHT TO PANDORA ROAD PICK UP PASSENGERS RIGHT TO PHARTHENON STREET PICK
UP PASSENGERS RIGHT TO CHARTFORD DRIVE PICK UP PASSENGERS, RIGHT TO CHARTFORD DRIVE PICK UP PASSENGERS, LEFT TO SUNFORD
DRIVE PICK UP PASSENGERS, RIGHT TO ALLENFORD DRIVE PICK UP PASSENGERS, LEFT TO DIPSIDE ROAD PICK UP PASSENGERS, LEFT TO
HANNAFORD DRIVE PICK UP PASSENGERS, LEFT TO CANEHAVEN DRIVE PICK UP PASSENGERS, INTO BROOKDALE DRIVE PICKUP PASSENGERS,
LEFT TO CARDHAM DRIVE AND RETURN ON CARDHAM DRIVE TO JOIN CRESTBROOK DRIVE, LEFT TO PALMYIEW DRIVE PICK UP PASSENGERS LEFT LEFT TO CARDIAW DRIVE AND ACTURN ON CARDIAW DIVE TO JOIN CAES IBROOKD DRIVE, LEFT TO PALIVIEW DRIVE PICK UP PASSENGERS. TO TENANCE PARK DRIVE PICK UP PASSENGERS, RIGHT TOPALMYIEW DRIVE PICKUP PASSENGERS, RIGHT TOPALMYIEW DRIVE PICK UP PASSENGERS, RIGHT TO BROOKDALE DRIVE PICK UP PASSENGERS TO CANEHAVEN DR PICK UP PASSENGERS, RIGHT TO HANNAFORD DRIVE PICK UP PASSENGERS, RIGHT TO PHOENIX HIGHWAY, PICK UP PASSENGERS, LEFT TO LONGCROFT, RIGHT TO PANDORA STREET TO PHOENIX TAXI RANK NO86 IN PHOENIX PLAZA.

KZPRERC2759692 - UNIT 17, 18, 19, 20, 21 AND 22

PASSENGERS, LEFT TO CANEHAVEN DEVICE UP PASSENGERS, LEFT TO FOREST HAVEN DRIVE PICK UP PASSENGERS, RIGHT TO HOENIX TAXI RANK NO.86 IN PHOENIX PLAZA, PICK UP PASSENGERS, LEFT TO PARTHENON PICK UP PASSENGERS, RIGHT TO PHOENIX HIGHWAY PICK UP PASSENGERS, LEFT TO STANMORE DRIVE PICK UP PASSENGERS, LEFT TO GROVE END DRIVE PICK UP PASSENGERS, LEFT TO FORESTHAVEN DRIVE PICK UP PASSENGERS, RIGHT TO VIEWHAVEN DRIVE PICK UP PASSENGERS LEFT TO FOREST HAVEN DRIVE PICK UP PASSENGERS, LEFT TO FOREST HAVEN DRIVE PICK UP PASSENGERS, RIGHT TO HANNAFORD DRIVE PICK UP PASSENGERS, RIGHT TO PHOENIX HIGHWAY, PICK UP PASSENGERS, LEFT TO LONGCROFT, RIGHT TO PANDORA ROAD TO PHOENIX TAXI RANK IN PHOENIX PLAZA



LGKZNG08-2022-MAY

REGION: ALL

12.8

KZPRERC2759741 - PHOENIX TO VERULAM FROM PHOENIX PLAZA TAXI RANK NO.86 TOPHOENIX HIGHWAY PCIK UP PASSENGER, TO RANK NO.103 PICK UP PASSENGERS, RIGHT TO WHITEHOUSE PICK UP POINT, PICK UP PASSENGERS CONTINUE TO MT EDGECOMBE PICK UP POINT PICK UP PASSENGERS CONTINUE ON RIO3, LEFT TO M27 (JABU NGCOBO DRIVE) INTO IRELAND STREET VERULAM AND RETURN ON THE SAME ROUTE.

PHOENIX TO VERULAM (ALTERNATIVE ROUTE)

FROM PHOENIX TAXI RANK NO.86 PICK UP PASSENGERS LEFT TO PEGASUS STREET PICK UP PASSENGERS LEFT TO PHOENIX HIGHWAY PCIK UP PASSENGERS RIGHT TO INDUSTRIAL PARK PICK UP PASSENGERS, RIGHT TO FERNHAM DRIVE PICK UP PASSENGERS, LEFT TO LENHAM DRIVE PICK UP PASSENGERS, LEFT TO JG CHAMPION DRIVE PICK UP PASSENGERS, LEFT TO RI02 (GOPALAL HURBANS) RIGHT TO M27, LEFT RO IRELNAD STREET TAXI RANK IN VERULAM.

RETURN ROUTE

FROM IRELAND STREET TAXI RANK IN VERULAM. INTO M27 (JABU NGCOBO) RIGHT TO OLD MAIN ROAD. RIGHT TO PHOENIX PLAZA TAXI RANK IN PHOENIX PLAZA.

12.9 KZPRERC2759790 - PHOENIX TO MT EDGECOMBE

REPRENZE 399 - FROENIX TO WIT DEGECOMOR FROM PHOENIX TAXI RANK NO.86 IN PHOENIX PLAZA PICK UP PASSENGERS LEFT TO PANDORA STREET PICK UP PASSENGERS LEFT TO PARTHENON PICK UP PASSENGERS RIGHT TO PHOENIX HIGHWAY PICK UP PASSENGERS RIGHT TO RIO2, LEFT TO SIPHOSETHU ROAD, LEFT TO FLANDERS DRIVE TO FLANDERS MALL IN MT. EDGECOMBE AND RETURN TO PHOENIX PLAZA TAXI RANK NO86 IN PHOENIX PLAZA ON THE SAME ROUTE.

12.10

KZPRERC2759839 - PHOENIX TO DURBAN FROM PHOENIX TAXI RANK NO.86 IN PHOENIX PLAZA PICK UP PASSENGERS, LEFT TO PANDORA STREET PICK UP PASSENGERS, LEFT TO PARTHENON PICK UP PASSENGERS, RIGHT TOPHOENIX HIGHWAY PICK UP PASSENGERS, RIGHT TO R02, LEFT TO SIPHOSETHU ROAD, LEFT TO FLANDERS DRIVE, INTO M41, RIGHT INTO BRAMFISHER ROAD, LEFT TO SOLDIERS WAY LEFT TO DENNIS HURLEY STREET, LEFT TO INGCUCE STREET LEFT TO A B XUMA STREET INTO RANK NO79 IN DURBAN.

RANK 39 IN DURBAN

FROM BRAMFISHER ROAD LEFT TO GREY STREET LEFT TO PRINCE EDWARD STREET TO RANK NO39 IN DURBAN AND RETURN TO PHOENIX. RANK 57 IN DURBAN

FROM JULIUS NYERERE AVENUE RIGHT TO MARKET ROAD RIGHT TO JOHANNES NKOSI STREET TO RANK57 IN DURBAN AND RETURN TO PHOENIX. RANK 250 IN DURBAN
FROM BRAMFISHER ROAD INTO DAVID WEBSTER STREET RIGHT TO JULIUS NYERERE AVENUE, RIGHT TO MARKET ROAD TAXI RANKNQ250 AND



LGKZNG08-2022-MAY

REGION: ALL

1)	Application Number: APP0140476	2)	Gazette Number: LGKZNG08-2022-MAY
3)	Applicant: SP TSHABALALA ID NO. 9603175491085 Association: KLIPRIVER TAXI ASSOCIATION	4)	Applicant Address: P. O BOX 2711 LADYSMITH 3370
5)	Existing Licence Holder: MBUYAZWE MESHACK TSHABALALA ID NO. 6202225302088	6)	Existing Licence Holder Address: P O BOX 559 LADYSMITH 3370
7)	Type of application: DECEASED TRANSFER AND NEW OPERATING LICENCE	8)	Operating Licence Number: LGKZN0303000102
9)	Vehicle Type: MINIBUS	10)	1 X 14 (SEATED) + 0 (STANDING)
11)	Region: UTHUKELA		
12.1	2202DI2202DH00051075 - STEADVILLE TO LADYSMITH / LYELL STREET TAXI RANK		
	INBOUND.		
	FROM STEADVILLE TAXI RANK AT MADIBA STREET, JOIN CEMETRY ROAD, TURN LEFT TO ILIING ROAD, OFF AND LOAD PASSENGERS, TURN RIGHT TO ALFRED STREET, TURN LEFT TO CRAWSHAW ROAD, JOIN LYELL STREET, TURN LEFT TO LYELL STREET TAXI RANK. OUTBOUND.		
	FROM LYELL STREET TAXI RANK, TURN LEFT TO QUEEN STREET, TURN RISTREET, TURN LEFT TO ILLING ROAD, OFF LOAD AND LOAD PASSENGERS TAXI RANK.		
12.2	2202DI2202DH00051076 - STEADVILLE TO PIETERS INDUSTRIAL AREA.	·	

FROM STEADVILLE TAXI RANK, JOIN MADIBA ROAD, TURN LEFT TO TSAKANE ROAD, TURN RIGHT TO PIETERS ROAD, AND PROCEED TO PIETERS INDUSTRIAL AREA, RETURN USING THE SAME ROUTE



LGKZNG08-2022-MAY

REGION: ALL

3)

Applicant: ZA MBOTHO ID NO. 4501145179084 Association: IZINGOLWENI TAXI OWNERS ASSOCIATION

Existing Licence Holder: NOT APPLICABLE **ID NO.** NOT APPLICABLE 5)

Type of application: NEW OPERATING LICENCE 7)

Region: UGU-OGWINI 11)

Vehicle Type: MINIBUS 9)

Gazette Number: LGKZNG08-2022-MAY 2)

Applicant Address: 4) P O BOX 247 IZINGOLWENI

Existing Licence Holder Address: NOT APPLICABLE 6)

Operating Licence Number: LGKZN1003000608 8)

1 X 15 (SEATED) + 0 (STANDING) 10)

21008S2100HE10050765 - IZINGOLWENI TO PORT SHEPSTONE TAXI RANK.

FROM IZINGOLWENI TAXI RANK TAKE 1284, THEN TURN LEFT TO N2-22 STRAIGHT THROUGH TO PORT SHEPSTONE TAXI RANK AND RETURN ALONG THE SAME ROUTE.

12.2 21008S21004R10050684 - IZINGOLWENI TO DURBAN

FROM APPROVED TAXI RANK IN IZINGOLWENI, TURN LEFT INTO N2-22, AND TURN LEFT INTO M4. PROCEED ALONG M4 TO DURBAN APPROVED TAXI RANK. OFFLOAD, LOAD AND RETURN ALONG THE FORWARD ROUTE IN REVERSE.



LGKZNG08-2022-MAY

REGION: ALL

1) Application Number: APP0140504

 Applicant: MN JULA ID NO. 6302170630085

Association: BAMBANANI TAXI ASSOCIATION(KZN)

5) Existing Licence Holder: AT JULA

ID NO. 6009035828081

Vehicle Type: MINIBUS

2) Gazette Number: LGKZNG08-2022-MAY

4) Applicant Address: PO. BOX 620 MUNSTER

6) Existing Licence Holder Address:

P O BOX 620 MUNSTER

4278

Type of application: DECEASED TRANSFER

8) Operating Licence Number: LGKZN1003001255

10) 1 X 15 (SEATED) + 0 (STANDING)

11) Region: UGU-OGWINI

12.1 2206FG220BGG00194259 - PORT EDWARD TO WOZA / NZIMAKWE ROUTE

FROM PORT EDWARD TAXI RANK TURN RIGHT INTO MAIN ROAD ROBOT, PROCEED #61 TOLL TOWARDS MARGATE, PROCEED #61 PALM BEACH, TURN LEFT TOWARDS IZINGOLWENI. NZIMAKWE ROAD ---TARR ROAD, PROCEED TO MUNSTER ROAD ?MUNSTER SHOPPING CENTRE, TURN RIGHT INTO IZINGOLWENI GRAVEL ROAD PASS JERICHO STORE PICK UP AND DROP OFF AT GATE STORE, THONGASI ROAD 10097, TURN RIGHT D0861- WOZA ROAD, PROCEED STRAIGHT ALONG WOZA ROADD, TURN LEFT TO PORT EDWARD TAXI RANK.

12.2 | 2206FG220BGG00194260 - PORT EDWARD - XOLO/ GCILIMA ROUTE

FROM PORT EDWARD / XOLO/ GCILIMA ROUTEPORT EDWARD TAXI RANK TOWARDS XOLO ROUTE TRIBAL AREA, PORT EDWARD/ IZINGOLWENI TARR ROAD, TURN RIGHT PENDUKA TOWARDS GCILIMA AND MARGATE TAXI RANK, PROCEED WITH GRAVEL ROAD --- PENDUKA MANZAMHLOPHE GRAVEL ROAD, PROCEED PASS JABULANI STORE 01095 GRAVEL XOLO SERVICE GRAVEL ROAD, PROCEED ALONG TOWARDS GCILIMA, KWA MKHIZE STORE? DROP OFF AND PICK UP, TURN LEFT TO 01092 NKOTHANENI, TURN AROUND AT NKOTHANENI/THUTHUKA TAXI RANK, TURN RIGHT OKHUSHWINI GRAVEL ROAD. THOKOTHE ROAD SERVICE DELIHLAZO TAXI RANK. TURN AROUND SAME BACK.

12.3 2206FG22067A00194261 - PORT EDWARD TO PORT SHEPSTONE

FROM PORT EDWARD TAXI RANK TURN RIGHT TO THE ROBOT, AT THE ROBOT TURN LEFT TO B1 AND PROCEED WITH R61 TOWARDS MUNSTER PICK UP AND DROP OFF AT MUNSTER, PROCEED TO TRAFALGAR PICK UP AND DROP OFF AND PROCEED TOWARDS SAN LAMEER PICK UP AND DROP OFF AND PROCEED STRAIGHT WITH B1, TURN LEFT TO ALFORD ROAD AND TURN RIGHT WITH ALFORD TO R620, PROCEED WITH R620 MARINE DRIVE TO MANABA PICK UP AND DROP OFF AT MANABA BUS STOP, PROCEED WITH MARINE DRIVE UVONGO PICK UP AND DROP OFF AT ST MICHAELS, PROCEED TO SHELLY BEACH STOP AT ABRI SPIES PICK UP AND DROP OFF, PROCEED WITH MARINE DRIVE TOWARDS MC DONALDS FARM STOP AND DROP OFF PORT SHEPSTONE TECHNIKON PROCEED WITH MATURN RIGHT AT QUARRY ROAD INTERSECTION TURN LEFT IN BAZLEY ROAD TURN LEFT IN BAZLEY ROAD TURN LEFT IN ROAD TURN LEFT IN RYDER STREET ACROSS NELSON MANDELA INTO PORT SHEPSTONE TAXI RANK SAME ROUTE BACK TO PORT EDWARD. (CHANGE OF STARTING POINT) AS PER THE DECISION OF THE BOARD.

12.4 2206EV2206EZ00194264 - MVUTSHINI TO MARGATE.

FROM MVUTSHINI STAR POINTS TAXI RANK, PROCEED WITH GRAVEL ROAD TO MANKUNTSHANE PICK UP AT MBHELE BUS STOP, TURN RIGHT TO D1091 AT BANGUNI STORE PICK UP BANGUNI STORE, PROCEED THEN TURN LEFT INTO GRAVEL ROAD OATLANDS TOWARDS GAMALAKHE, TURN RIGHT INTO FASCADALE ROAD TO RAMSGATE PICK UP AND DROP OFF RAMSGATE TURN LEFT WITH 1820 TO MARGATE-PROCEED WITH MARINE DRIVE TURN RIGHT TO MARGATE TAXI RANK, SAME ROUTE BACK TO MVUTSHINI.

12.5 2206EO2206EZ00194265 - 8.GCILIMA ROUTE TO MARGATE.

FROM GCILIMA TAXI RANK, GCILIMA ROAD, MARGATE SERVICE TURN LEFT NKAMPINI MBAMBI HIGH SCHOOL PICK UP AND DROP OFF, MQADI STOPPING ZONE TURN RIGHT D203 BHOKODISA, STOP AT MHLABULUNGILE SCHOOL, THANDOKUHLE / SHAKA STORE DROP OFF AND PICK UP, PROCEED ALONG D203, TURN LEFT AT R61 TOWARDS MARGATE, TURN LEFT AT RAMSGATE TURN OFF, TURN LEFT IN MARINE DRIVE, TURN RIGHT INTO EMOYENI TAXI RANK, AND RETURN OPPOSITE ROUTE BACK.

12.6 220BGY2206EZ00194266 - .LAMONT ROUTE- MARGATE

FROM MANKUNTSHANE RANK, TURN RIGHT GRAVEL ROAD D1091, STOP MLONDE HIGH SCHOOL, PROCEED ALONG D1091 GRAVEL ROAD, DLAMINI STOP PICK UP AND DROP OFF, MTHOMBOTHI SCHOOL STOPPING ZONE, PROCEED ALONG TO LUDIMALA CLINIC --- PICK UP AND DROP OFF ZONE, LAMONT BIG STOP ? DROP OFF AND PICK UP ? DIP TANK, TURN OFF TO SERVICE ROAD NGWEMABALA, TURN TOWARDS SUNDUZA TAXI RANK. USE THE SAME ROUTE BACK TO MARGATE TAXI RANK AND RETURN.

12.7 220BGG2206EZ00194262 - PORT EDWARD TO MARGATE

FROM PORT EDWARD TAXI RANK TURN RIGHT TO THE ROBOT, AT THE ROBOT TURN LEFT TO **R**1 AND PROCEED WITH R61 TOWARDS MUNSTER PICK UP AND DROP OFF AT MUNSTER, PROCEED TO TRAFAL GAR PICK UP AND DROP OFF AND PROCEED TOWARDS SAN LAMEER PICK UP AND DROP OFF MARINA BEACH PROCEED TOWARDS SOUTHBROOM BUS STOP PICK UP AND DROP OFF, PROCEED STRAIGHT WITH **R**61, TURN LEFT TO ALFORD ROAD AND TURN RIGHT WITH ALFORD TO **R**620, PROCEED WITH R620 TO EMOYEN! TAXI RANK, SAME ROUTE BACK TO THE RANK.

12.8 2206EO2206EZ00194263 - GCILIMA TO MARGATE GCILIMA TAXI RANK.

FROM GCILIMA R-D MARGATE, SERVICE TURN LEFT NKAMPINI-MBAMBI HIGH SCHOOL PICK UP DROP OFF MQADI STOPPING ZONE, TURN RIGHT 1203-BHOKODISA, STOP AT MHLABULUNGILE SCHOOL, THANDOKUHLE STORE/SHAKA STORE DROP OFF AND PICK UP, PROCEED ALONG 1203, TURN LEFT R81 TOWARDS MARGATE, TURN LEFT AT RAMSGATE TURN OFF, TURN RIGHT AT ALFORD AVENUE, TURN LEFT IN MARINE DRIVE, TURN INTO EMOYE! TAXI RANK, RETURN SAME BACK TO GCILIMA.

12.9 2206FG2206EZ00055162 - MARGATE TO PORT EDWARD

FROM MARGATE TAXI RANK TURN LEFT TO MARINE DRIVE, PICK UP AT VILLA DEL SOL, TURN RIGHT ALFORD AVENUIB1 - TURN LEFT R61 TOLL ROAD, PROCEED WITH TOLL THROUGH SOUTHBHROOM, PICK UP AND DROP OFF SOUTHBROOM, PROCEED ALONG 16:20 TOWARDS PORT EDWARD, PICK UP AND DROPOFF AT SAN LAMEER, PROCEED ON THE 16:20 TOWARDS TRAFALGAR, PICK AND DROP OFF AT TRAFALGAR PROCEED ON THE 16:20 TOWARDS MUNSTER, PICK UP AND DROP OFF AT MINSTER, PROCEED ON THE 16:20 PICK UP AND DROP OFF AT MINSTER, PROCEED ON THE 16:20 PICK UP AND DROP OFF AT MINSTER, PROCEED TOWARDS SAME ROUTE BACK TO MARGATE.

12.10 2206FG2206FK00055163 - 2. PORT EDWARD /IZINGOLWENI/BRAEMER/MARGATE ROUTE.

FROM BRAEMAR ROAD, IZINGOLWENI, PORT EDWARD, TURN LEFT INTO BRAEMAR ROAD, PROCEED ALONG BRAEMAR ROAD TOWARDS IZINGOLWENI, TURN RIGHT - GRAVEL ROAD BRAEMAR/ NZIMANDE ROAD, ENKONENI STORE-DROP OFF AND PICK UP, PROCEED ALONG GRAVEL ROAD-ENKOMENI TOWARDS NZIMANDE, PROCEED ALONG PASS ENTABENI SCHOOL, PROCEED SOMBISI STORE, TURN LEFT 1861 TO WOZA PROCEED TO BAMBULA TAXI RANK TONGAAT ROAD TOWARDS PORT EDWARD PROCEED PAST TONGASI SCHOOL, TONGASI TAXI RANK,BALUNA ROAI TURN RIGHT TOWARDS PORT EDWARD TAXI RANK SAME ROUTE BACK.



LGKZNG08-2022-MAY

REGION: ALL

12.11 2206EO2206EZ00055165 - 4 PORT EDWARD / XOLO / GCILIMA ROUTE
PORT EDWARD TAXI RANK TOWARDS XOLO ROUTE TRIBAL AREA, PORT EDWARD / IZINGOLWENI TAR ROAD, TURN RIGHT PENDUKA TOWARDS
GCILIMA AND TOWARDS MARGATE TAXI RANK PROCEED WITH GRAVEL ROAD -PENDUKA MANZAMHLOPHE GRAVEL ROAD PROCEED PASS JABULANI
STORE D1095 GRAVEL XOLO SERVICE GRAVEL ROAD PROCEED ALONG TOWARDS GDILIMA, KWAMKHIZA STORE - DROP OFF AND PICK UP TURN LEFT
TO D1092 NKONENI, TURN AROUND AT NKONENI / TUTUKA TAXI RANK, TURN RIGHT - OKHUSHWINI GRAVEL ROAD - THOKOTHE ROAD - SERVICE
ROAD, DELIHLAZO TAXI RANK, TURN AROUND SAME ROUTE BACK.

12.12 2206EV2206EZ00055166 - GCILIMA TO MARGATE

GCILIMA TAXI RANK, GCILIMA ROAD, MARGATE, SERVICE - TURN LEFT NKAMPINI - MBAMBI HIGH SCHOOL PICK UP AND DROP OFF, MQADI STOPPING ZONE, TURN RIGHT D203 - BHODISA, STOP AT MHLABULUNGILE SCHOOL, THANDOKUHLE / SHAKA STORE DROP OFF AND PICK UP PROCEED ALONG D203, TURN LEFT R81 TOWARDS MARGATE, TURN LEFT AT AMSGATE TURN OFF, TURN RIGHT AT ALFORD AVENUE, TURN LEFT IN MARINE DRIVE, TURN RIGHT INTO EMOYENI TAXI RANK, RETURN OPPOSITE ROUTE BACK.

12.13 2206EZ2100CY00055167 - GCILIMA TO MARGATE TAXI RANK

2206E2Z10UC YOUUSS167 - GCILIMA TO MARGATE TAXT RANK
FROM MARGATE TAXT RANK TURN LEFT IN R61 MARINE DRIVE PROCEED ON THE R61 TOWARDS RAMSGATE, USE OLD RAMSGATE ROAD - ROAD AT
SOUTHBROOM, TURN RIGHT INTO BUSHY VALE NO.1 PROCEED ON GRAVEL ROAD COME OUT AT BUSHY VALE NO3 D337 - MARINA BEACH, PICK UP AT
GCILIMA PHATHWA HIGH SCHOOL, TURN ON THE RIO2MARINA BEACH, PICK AND DROP OFF ZONE AT SOUTHBROOM, TURN LEFT ON THE RIO2 TO
RAMSGATE, TAKE RAMSGATE TURN OFF ON TOLL ROAD, TURN RIGHT AT ALFORD AVENUE, TURN LEFT IN R1 MARINE DRIVE TURN RIGHT INTO
EMOYENI TAXI RANK.

12.14 | 2206EZ22067A00055168 - MVUSHINI TO MARGATE

MVUSHINI ROUTE TURN LEFT INTO MARINE DRIVE, PROCEED STRAIGHT INTO MARINE DRIVE ,TURN RIGHT INTO FASCADALE ROAD TURN RIGHT INTO GRAVEL ROAD - OATSLANDS - TOWARDS GAMALAKHE, TURN RIGHT INTO D1097,TURN LEFT INTO D1091 AT BUNGANI STORE PROCEED STRAIGHT INTO GRAVEL ROAD, PICK UP AND DROP OFF AT THE STAR POINTS RANK, MVUTSHINI STOP - OFF AND PICK UP, WILTON ROAD - PROCEED LEFT STOF AT MBHELE STOP - PICK UP AND DROP OFF POINTS, TURN RIGHT MANKUTSHANE ROAD GRAVEL ,TURN AROUND AT MANKUTSHANE RANK SAME ROUTE BACK TO MARGATE.

12.15 2206FG21008S10055171 - PORT EDWARD TO PORT SHEPSTONE

FROM TAXI RANK TURN RIGHT IN MARINE DRIVE - R61, PROCEED WITH MARINE DRIVE TOWARDS SHELLEY BEACH, MANABA PICK UP ON MARINE DRIVE - GOLDEN MOON, DROP OFF IN MARINE DRIVE - UVONGO BUS STOP UVONGO - MARINE DRIVE PICK UP AND DROP OFF AT ST. MICHAEL-ON-SEA PROCEED MARINE DRIVE R61 TOWARDS SHELLY BEACH, STOP AT ABRIE SPIES MARINE DRIVE AT PICK UP AND DROP OFF ZONE PROCEED WITH MARINE DRIVE, STOP AND PICK UP IN MARINE DRIVE (OLD DRIVE-IN), PROCEED WITH MARINE DRIVE-PICK UP AND DROP OFF AT OLD MCDONALDS FARM, STOP AND DROP OFF AT PORT SHEPSTONE TECHNIKON PROCEED WITH THE R61 - TURN RIGHT AT QUARRY ROAD INTERSECTION, TURN LEFT IN BAZELY ROAD, TURN LEFT IN CONNER STREET, TURN RIGHT IN DENNIS SHEPSTONE, TURN LEFT IN RYDER STREET ACROSS NELSON MANDELA DRIVE INTO PORT SHEPSTONE TAXI RANK SAME ROUTE BACK.

12.16 2206FG2206LS10055170 - 8. LAMONT ROUTE - MARGATE

FROM MANKUTSHANE RANK, TURN RIGHT GRAVEL ROAD D1091, STOP MONDE HIGH SCHOOL PROCEED ALONG D1091 GRAVEL ROAD, DLAMINI STOP PICK AND DROP OFF, MTHOMBOTHI SCHOOL STOPPING ZONE PROCEED ALONG TO LUDIMOLA CLINIC-PICK AND DROP OFF ZONE, LAMONG BIG STOP - STOP OFF AND PICK UP - DIP TANK, TURN OFF TO SERVICE ROAD NOMWEMABALA, TURN RIGHT TOWARDS SUNDUZA ROAD PROCEED STRAIGHT WITH DINGSTONE GRAVEL ROAD, TURN AROUND AT SUNDUZA TAXI RANK USE THE SAME ROUTE BACK TO MARGATE TAXI RANK AND RETURN.

12.17 22067A22067A00055173 - FROM BAMBANANI TAXI RANK TO POINT WITHIN THE PROVINCE OF KZN ONLY. NO PICKING UP OR SETTING DOWN OF PASSENGERS EN ROUTE.

12.18 220BGG2206FG00194258 - PORT EDWARD / BRAEMAR/IZINGOLWENI/ MARGATE ROUTE

STARTING POINT – BREAMER ROAD, IZINGOLWENI, PORT EDWARD TURN LEFT INTO BREAMER ROAD. PROCEED ALONG BREAMER ROAD TOWARDS IZINGOLWENI, TURN RIGHT- GRAVEL ROAD BREAMER /NZIMAKWE ROAD, ENKONENI STORE- DROP OFF AND PICK UP, PROCEED ALONG GRAVEL ROAD – ENKONENI TOWARDS NZIMAKWE, PROCEED ALONG, PASS ENTABENI SCHOOL, PROCEED SOMPISI STORE, TURN LEFT 1861 TO WOZA, PROCEED TO BHAMBULA TAXI RANK, THONGASI ROAD TOWARDS PORT EDWARD, PROCEED PASS THONGASI SCHOOL, THONGASI TAXI RANK, BALULA ROAD, TURN RIGHT TOWARDS PORT EDWARD TAXI RANK, SAME ROUTINE BACK.



LGKZNG08-2022-MAY

REGION: ALL

Application Number: APP0140518

Applicant: TE PHUNGULA 3) ID NO. 5010235676081
Association: NOT AVAILABLE

Existing Licence Holder: NOT APPLICABLE 5)

ID NO. NOT APPLICABLE

Type of application: NEW OPERATING LICENCE

Vehicle Type: MINIBUS

Region: UGU-OGWINI 11)

2) Gazette Number: LGKZNG08-2022-MAY

4) **Applicant Address:** HIBBERDENE

Existing Licence Holder Address: NOT APPLICABLE 6)

8) Operating Licence Number: NOTAVAILABLE

1 X 15 (SEATED) + 0 (STANDING) 10)

KZPRERC2868227 - SCHOLARS AND THEIR PERSONAL EFFECTS:
PHUNGULA RESIDENCE TO PENNINGTON PRIMARY SCHOOL
STARTING POINT FROM PHUNGULA RESIDENCE AND PROCEED TOWARDS SBHEKULWANDLE SCHOOL TO COLLECT AMAHLE CHILIZA, I PROCEED 12.1 STARTING POINT FROM PHUNGULA RESIDENCE AND PROCEED TOWARDS SBHEKULWANDLE SCHOOL TO COLLECT AMAHLE CHILIZA, I PROCEED ONWARDS AND JOIN PIPE ROAD WHERE I PICK UP ANDISWA NTIMBANE AND INAZIMULO NKOMO ATBH:30, AT DUMA SCRAPYARD I COLLECT AMAHLE NZAMA AND PROCEED TO FETCH SLINDOKUHLE MSOMI ON THE SAME ROAD, FURTHER DOWN THE ROAD I COLLECT TWO MORE BOYS, THANDOLWETHU AND CEBOLENKOSI MKHIZE, I THEN CROSS THE HIGHWAY TO JOIN MANKA ROAD 1951 TO FETCH TWO MORE BOYS, LINDO AND CEBO XABA AND TWO GIRLS, SPHESIHLE AND MBALENHLE PAKKIES, I THEN DRIVE BACK TO COLLECT ESIHLE AND SUNSHINE ON THE SAME ROAD, D951 I PROCEED UNTIL I JOIN THE RIO2 AND TURN LEFT TOWARDS HIBBERDENE, BEFORE MHLUNGA RIVER I TURN LEFT TO JOIN THE 18 TO DURBAN AND DRIVE UNTIL THE OFF RAMP FOR UMZINTO AND SEZELA MILL I TURN RIGHT ONTO THE RIO2 AND TAKE THE RIGHT HAND TURN INTO SEZELA WHERE THE TWO SCHOOLS ARE SITUATED, I CONTINUE TO SEZELA SCHOOL DROP OFF ZONE AND HAVE FIVE LEARNERS DISEMBARK THERE, I THEN DRIVE TO PENNINGTON PRIMARY SCHOOL.

IN THE AFTERNOON I REVERSE THE DROP OFF ONDER. THE FIRST CHILD THAT IS TRANSPORTED HOME IS THE LAST CHILD THAT I COLLECT THAT MORNING AND I CONTINUE TO REVERSE THE ROUTE UNTIL THE LAST CHILD IS DELIVERED SAFELY HOME AT APPROXIMATELY5:40.



LGKZNG08-2022-MAY

REGION: ALL

Application Number: APP0140532

Applicant: GH DHLAMINI ID NO. 6803030426085

3)

Association: MADADENI TAXI OWNERS ASSOCIATION

Existing Licence Holder: NOT APPLICABLE **ID NO.** NOT APPLICABLE 5)

- Type of application: NEW OPERATING LICENCE 7)
- Vehicle Type: MINIBUS 91
- Region: AMAJUBA 11)

- Gazette Number: LGKZNG08-2022-MAY
- 4) **Applicant Address:** HOUSE NO:6873 SECRTION 4 MADADENI 2951

2)

Existing Licence Holder Address: 6)

NOT APPLICABLE

- Operating Licence Number: LGKZN0103001247 8)
- 1 X 15 (SEATED) + 0 (STANDING) 10)
- 2202BR2202BR00047653 KWAHOFINA ECANAN SECTION TO MADADENI TOWNSHIP
 FROM KWAHOFINA CANAN SECTION NEW SETTLEMENT HOUSING AND THE RIVERSIDE PROCEED STRAIGHT ON ROAD BETWEEN SECTION3 AND
 RIVERSIDE HOUSING AT FOUR WAY STOP PROCEED STRAIGHT VIA METHODIST CHURCH VIA SECTIONI CLINIC AND TAXI RANK, TURN RIGHT AT
 SECTION 1 RANK PROCEED STRAIGHT TURN LEFT AT KWAMAVUSO CORNER HOUSE PROCEED STRAIGHT TURN LEFT AT LUTHERAN CHURCH
 PROCEED STRAIGHT TURN RIGHT AT EMBONGOLWENI CHURCH, VIA BP GARAGE VIA AMAJUBA DISTRICT OFFICE IKHWEZI SECTION AND VIA SAPS
 STATION MADADENI AT ROBOT TURN RIGHT TO INGAGANE INTERSECTION, TURN RIGHT AT THE ROBOT CROSSING INGAGANE RIVER VIA MATUKUSA
 NEW TOWNSHIP AT KEYWAY MOTORS (MASTUKUSA) ROBOT PROCEED STRAIGHT VIA RAILWAY STATION KARBOCHEM, TURN LEFT ENTER ROAD MI
 AND TURN RIGHT INTO ALLEN STREET TO NEWCASTLE, VIA ARBOR PARK TOWN HOUSES, PROCEED ON ALLEN STREET ENTER NEWCASTLE, TURN
 LEFT AT KIRKLAND STREET, TURN RIGHT AT VOORTREKKER STREET PROCEED STRAIGHT ACROSS TERMINUS STREET TAXI RANK RETURN WITH
 SAME ROUTE TO MADADENI TOWNSHIP. TURN RIGHT AT KEYWAY MOTORS ROBOT INTO ALBERT WESSWLS ROAD VIA EMBHODINI (NEWCASLE
 TEXTILLE INDUSTRIES AND HEAVY ENGINEERING INDUSTRY), PROCEED STRAIGHT ENGEN GARAGE VIA FOUR WAY STOP PROCEED STRAIGHT, TURN
 RIGHT AT ROBOT VIA KARDBRO TESTING STATION, TURN RIGHT ENTER HARDWICK STREET, TURN LEFT AT KINGS HOTEL INTO HARDING STREET
 PROCEED STRAIGHT, TURN RIGHT AT BP GARAGE AND BRADROWS FURTHERS, INTO ALLEN STREET PROCEED STRAIGHT, TURN LEFT AT KIRKLANDS
 STREET, TURN WITH SAME ROUTE TO MADADENI TOWNSHIP. 12.1 2202BR2202BR00047653 - KWAHOFINA ECANAN SECTION TO MADADENI TOWNSHIP RETURN WITH SAME ROUTE TO MADADENI TOWNSHIP.
- 2100F52207J510057625 NEWCASTLE (MADADENI 6) TO VRYHEID 12.2 FROM NEWCASTLE TAXI RANK AND FROM MADADENI SECTIONS TO VRYHEID FROM NEWCASTLE TAXI RANK IN NEWCASTLE PROCEED STRAIGHT ACROSS TERMINUS STREET, INTO VOORTREKKER STREET, TURN LEFT AT KIRKLAND STREET, TURN RIGHT AT ALLAN STREET (MAIN STREET) PROCEED STRAIGHT VIA ARBOR PARK SUBURBS, TURN LEFT ENTER N11 ROAD PROCEED STRAIGHT, TURN RIGHT INTO P483 PROCEED STRAIGHT TURN LEFT AT CAVERN ROBOT TO (PICK UP POINT) SECTIONS RETURN THE SAME ROAD TO CAVERN ROBOT, TURN LEFT AT ROBOT, ENTER \$83 ROAD, VIA OSIZWENI TO UTRECHT, TURN RIGHT AT UTRECHT ROAD INTERSECTION ENTER \$84 ROAD PROCEED.
- 12.3 2100F52202EN10057626 - NEWCASTLE TO ESTCOURT FROM NEWCASTLE APPROVED TAXI RANK, TURN RIGHT AT VOORTREKKER, TURN LEFT TO KIRKLAND STREET, TURN RIGHT ENTER ALLEN STREET, TURN RIGHT TO N11, TURN LEFT TO HELPMEKKAR, TURN TO PETERS ROAD, TURN RIGHT TO COLENSE ROAD, TURN LEFT TO R103, ENTER ALEXANDRA ROAD, TURN RIGHT TO HARDING STREET ENTER APPROVED ESTCOURT TAXI RANK. RETURN WITH THE SAME ROUTE TO NEWCASTLE.
- 2100F52100BF10057627 NEWCASTLE TO LADYSMITH.
 FROM NEWCASTLE APPROVED TAXI RANK PROCEED ACROSS TERMINUS STREET ENTER VOORTREKKER STREET TURN LEFT AT KIRKLAND STREET,
 TURN RIGHT ENTER ALLEN STREET, TURN RIGHT TO NI1 JOIN CRAWCHAW STREET, TURN LEFT ENTER LADYSMITH APPROVED TAXI RANK RETURN
 WITH THE SAME ROUTE TO NEWCASTLE.
- 12.5 2100F522068T10057628 - NEWCASTLE TO PITERMARITZBURG 2100 322000 TOO 322000 TOO 32200 TOO APPROVED TAXI RANK. RETURN WITH THE SAME ROUTE TO NEWCASTLE.
- 12.6 2100F52206LS10057629 - NEWCASTLE TO DURBAN FROM NEWCASTLE APPROVED TAXI RANK, PROCEED ACROSS TERMINUS STREET, TURN RIGHT AT VOORTREKKER STREET, TURN LEFT INTO KIRKLAND STREET, TURN RIGHT ENTER ALLEN STREET PROCEED STRAIGHT, TURN RIGHT TO N1, TURN LEFT TO HELPMEKKAR, TURN RIGHT TO PETERS ROAD, TURN RIGHT TO COLENSO ROAD, TURN LEFT TO ALBERT ROAD TURN RIGHT TO MNGENI ROAD ENTER APPROVED DURBAN TAXI RANK CORNER OF UMNGENI ROAD AND OSBORN ROAD. RETURN WITH THE SAME
- 2202BR2202BR00057631 MADADENI TO ALL SECTIONS
 FROM MADADENI SHOPRITE SHOPPING CENTRE TO ALL SECTIONS WITHIN MADADENI TOWNSHIP. PICK AND DROP TO AND FROM AND TURN TO
 MADADENI SHOPRITE SHOPPING CENTRE. 12.7
- 2202BQ2100F500057632 NEWCASTLE TAXI RANK TO NEWCASTLE TOWNLANDS
 FROM TAXI RANK INTO TERMINUS STREET TURN LEFT AT VOORTREKKER STREET TURN LEFT INTO KIRKLAND STREET, TURN LEFT INTO ALLEN
 STREET, PROCEED STRAIGHT TURN RIGHT AT DRAKENSBURG DRIVE PROCEED STRAIGHT, VIA MONTE VISTA, TURN LEFT INTO AQUAMARINE DRIVE,
 TURN RIGHT INTO AMETHYST ROAD PROCEED STRAIGHT TURN RIGHT AT DRAKENSBURG DRIVE, TURN LEFT INTO VICTORIA ROAD PROCEED
 STRAIGHT VIA AMAJUBA LODGE, CHECKERS SHOPPING CENTRE, TURN RIGHT AT ROBOT INTO ALLEN STREET PICK AND DROP TO AND FROM.
 RETURN WITH SAME ROUTE TO NEWCASTLE TAXI RANK. 12.8
- 12.9 2100F522076I10057639 - NEWCASTLE TO NONGOMA 2100F522076I10057639 - NEWCASTLE TO NONGOMA
 MADADENI TO SECTION 6 IN NEWCASTLE TO NONGOMA.
 FROM MADADENI TO SECTION 6 IN NEWCASTLE TO NONGOMA.
 FROM MADADENI SECTION 6 PROCEED STRAIGHT TO CAVAN FARM ROBOT, TURN LEFT ROAD INTERSECTION ENTER P483 ROAD, VIA OSIZWENI TO
 UTRECHT, TURN RIGHT AT UTRECHT ROAD INTERSECTION ENTER P34 ROAD PROCEED STRAIGHT VIA NHLAZADELO SCHOOL, TURN LEFT AT BLOOD
 RIVER ENTER R33 AND R34 TO VRYHEID PROCEED STRAIGHT AT CROSS ROADS BEFORE REACHING VRYHEID ON REACHING R34 ROAD PROCEED
 STRAIGHT VIA BHEKUZULU TOWNSHIP ENTER P39 ROAD LOUWSBURG, PROCEED STRAIGHT VIA DRIEFONTEIN, VIA CORONATION, TURN RIGHT
 ENTER R618 ROAD VIA NGOME FOREST, VIA BENEDICT HOSPITAL TO NONGOMA TOWN PROCEED STRAIGHT ENTER NONGOMA TAXI RANK, RETURN
 SAME ROUTE TO MADADENI SECTION 6 AND NEWCASTLE.
- 2100F521005B10057640 NEWCASTLE TO EMPANGENI.
 FROM MADADENI SECTION 6 AND NEWCASTLE TAXI RANK. FROM NEWCASTLE TAXI RANK PROCEED ACROSS TERMINUS STREET INTO
 VOORTREKKER STREET, TURN LEFT AT KIRKLAND STREET, TURN RIGHT AT ALLEN STREET PROCEED STRAIGHT VIA ARBOR PARK SUBURB, TURN
 LEFT INTO N11 ROAD PROCEED STRAIGHT TURN RIGHT TO P483 ROAD VIA BLAAUBOSCH OSIZWENI TO UTRECHT, TURN RIGHT AT UTRECHT ROAD
 INTERSECTION ENTER R34 ROAD PROCEED STRAIGHT TURN LEFT AT BLOODRIVER ENTER R38 ROAD AND R34 PROCEED STRAIGHT VIAN STILWATER
 BP GARAGE ON ROAD TO VRYHEID, TURN RIGHT AT CROSS ROADS BEFORE ENTERING VRYHEID PROCEED ON R4 ROAD VIA VRYHEID PROCEED
 STRAIGHT VIA MELMOTH, TURN LEFT AT ENKWALINI NDUNDULU AREA PROCEED STRAIGHT ON R44 ENTER EMPANGENI MAIN ROAD TURN RIGHT AT 12.10 BOXER SHOPPING CENTER ENTER ?A? TAXI RANK EMPANGENI, RETURN SAME ROUTE TO MADADENI SECTION6 NEWCASTLE.



LGKZNG08-2022-MAY

REGION: ALL

12.11 2100F571005R10057656 - NEWCASTLE TO FRANKFORT

> FROM NEWCASTLE TAXI RANK EXIT WITH VOORTREKKER STREET AND TURN LEFT TO34 KIRKLAND STREET AND TURN LEFT TO 31 ALLEN STREET AND TURN LEFT TO ROAD R34 TURN RIGHT TO R103 AND TURN LEFT TO R34 ENTER WITH BACK STREET FRANKFORT WITH RIGHT AND TURN RIGHT NAMAHADI STREET ENTER INTO APPROVED TAXI RANK IN FRANKFORT AND RETURN USING THE SAME ROUTE.

12 12 2100E52202BO00057662 - NEWCASTLE TO NORMANDEEN

> FROM NEWCASTLE TAXI RANK EXIT WITH TERMINUS STREET TURN LEFT WITH SUTHERLAND STREET TURN RIGHT WITH SCOTT STREET TO LENNOXTON WITH ROAD P39 TO NORMANDIEN PICK AND DROP RETURNING USING SAME ROUTE

12.13 2202BQ2207B500057663 - NEWCASTLE TO UTRECHT

> FROM NEWCASTLE TAXI RANK WITH VOORTREKKER STREET TURN LEFT TO34 KIRKLAND STREET AND TURN LEFT TO31 ALLEN STREET AND TURN LEFT TO JOIN N11 ROAD TURN RIGHT TO UTRECHT ROAD AND TURN LEFT TO UTRECHT INTO APPROVED TAXI RANK AND RETURN BACK USING THE SAME ROUTE

2100F521004P10057664 - NEWCASTLE TO DUNDEE.

FROM NEWCASTLE APPROVED TAXI RANK PROCEED ACROSS TERMINUS STREET, ENTER VOORTREKKER STREET TURN LEFT TO KIRKLAND STREET TURN RIGHT ENTER ALLEN STREET, PROCEED TURN LEFT TO M1 PROCEED STRAIGHT TURN LEFT TO R621 VIA NDH ENTER PROCEED STRAIGHT VIA HUTTERNSPRUT TURN LEFT TO DUNDEE ENTER LANDMAN STREET TURN LEFT ENTER DUNDEE APPROVED TAXI RANK RETURN WITH SAME ROUTE

12.15 2202BR2202BR00057620 - MADADENI (JOBSTOWN / EMASONDEZA) TO MADADENI

FROM KWADANISA STOP JOBSTOWN, TURN RIGHT ON ROAD D1335, VIA ZUKA TRUST FARM, TURN LEFT JOBSTOWN SCHOOL AND ISIKHALISEZWE S. PRIMARY SCHOOL, PROCEED ACROSS THEKU RIVIA MASKRAAL PROCEED STRAIGHT, ENTER SECTION MADADENI, TURN RIGHT AT ISCOR HOSTEL, VIA ISCOR HOSTEL (INGOAY) HOSTEL) PROCEED STRAIGHT TURN LEFT AT EMATSHENI AMHLOPHE, TURN RIGHT AT CORNER HOUSE KWAMDLALOSE PROCEED STRAIGHT TURN LEFT SHOPRITE CHECKERS ENTER CHECKERS AND RETURN WITH SAME ROUTE TO MASONDEZA. ALTERNAIVE ROUTE FROM KWAMDLALOSE CORNER HOUSE PROCEED STRAIGHT VIA CHECKERS SHOPPING CENTER, VIA SECTION3 CLINIC, TURN RIGHT AT ROAD INTERSECTION PROCEED STRAIGHT VIA KWASIBALI TURN LEFT AT METHODIST CHURCH PROCEED STRAIGHT VIA SECTION 1 TAXI RANK VIA EKHUZANI, VIA EMBONGOLWENI, VIA BP GARAGE, VIA IKHWEZI SECTION, VIA MADADENI POLICE STATION AT THE ROBOT TURN LEFT PROCEED STRAIGHT ENTER MAGISTRATE AND WELFARE OFFICE PARKING AND LOAD / OFFLOAD. RETURN THE SAME ROUTE TO MADADENI PROCEED STRAIGHT ENTER MAGISTRATE AND WELFARE OFFICE PARKING AND LOAD / OFFLOAD. RETURN THE SAME ROUTE TO MADADENI CHECKERS.

12.16 2202BR2202BR00057621 - MADADENI TO MADADENI (SIBHASHA KILBARCHAN)

FROM NEWCASTLE TAXI RANK, TURN LEFT INTO TERMINUS STREET, TURN RIGHT AT VOORTREKKER STREET, TURN LEFT AT KIRKLAND STREET, ANI TURN RIGHT AT ALLEN STREET.

ALTERNATIVE.

FROM NEWCASTLE TAXI RANK, TURN RIGHT AT TERMINUS STREET, TURN LEFT AT SUTHERLAND STREET, TURN LEFT AT HOSPITAL VIA PROVINCIAL HOSPITAL NEWCASTLE PRISON TURN RIGHT INTO ALLEN STREET, PROCEED TURN RIGHT INTON 1 LADYSMITH ROAD, TURN RIGHT TO INDIAN VILLAGE RETURN SAME ROUTE ACROSS N11, LEFT INTO KILBARCHEN VILLAGE, TURN LEFT AT4TH AVENUE RETURN SAME ROUTE TURN LEFT INTO KILBARCHEN VILLAGE, TURN LEFT AT4TH AVENUE RETURN SAME ROUTE TURN LEFT INTO KILBARCHEN GOLF CLUB RETURN SAME ROUTE TURN LEFT, AT BUTHELEZI STREET VIA OLD POWERSTATION, PROCEED STRAIGHT INTO INGAGANE TOWNSHIP OFFICE RETURN WITH SAME ROUTE TO MADADENI

ROUTE FROM NEWCASTLE TAXI RANK PROCEED ACROSS TERMINUS STREET, TURN LEFT AT VOORTREKKER STREET, TURN RIGHT AT KIRKLAND STREET, PROVIN NEWCASTLE TAXT RAIN PROCEED ACROSS TERMINUS STREET, TO KIN LEFT AT VOORTREARER STREET, TURN RIGHT AT MIRALAND STREET VIA PER PROCEED STRAIGHT TURN LEFT AT HOSPITAL STREET PROCEED STRAIGHT TURN RIGHT ALLEN STREET VIA PER PARK SUBURB, TURN LEFT ENTER IN 1 TURN RIGHT INTO P483 ROAD TO MADADENI, OSED STRAIGHT VIA ROY POINT CEMETERY, PROCEED STRAIGHT VIA ROY POINT CEMETERY, PROCEED STRAIGHT ENTER VEZIBUHLE SETTLEMENT (KNOWN AS EMPONGPONGWEN) RETURN WITH THE SAME ROUTE TO NEWCASTLE APPROVED TAXI RANK. ALTERNATIVE TO ROUTE11TURN RIGHT TO BALLANGEIGCH AND RETURN AND TURN LEFT TO VEZIBUHLE.

12.17 2100F52202BQ00057623 - NEWCASTLE TO NEWCASTLE (IMPONDO/BAHLOKAZI)

FROM NEWCASTLE APPROVED TAXI RANK, TURN RIGHT AT TERMINUS STREET, TURN LEFT AT GURTHERLAND STREET, TURN RIGHT AT SCOTTS STREET, VIA PICK N PAY SHOPPING CENTRE, PROCEED STRAIGHT VIA CAPRICORNA HOTEL, ENTER BOUNDARY STREET AT LENOXTON TOWNSHIP, PROCEED VIA CALTEX GARAGE (PETROL), VIA RICHVIEW CIVIC HALL, VIA BABS SCRAP YARD, VIA NCANDU COMBINED SCHOOL, TURN LEFT AT CHEMSFORD ROAD, VIA FARMERS ASSOCIATION AUCTION SALE, TURN RIGHT TO ROAD 1502 TO EKUSENI YOUTH DEVLOPMENT CENTRE, ENTER CHEMPSFORD ROAD, PROCEED STRAIGHT. AT CHEMPSFORD DAM, TURN RIGHT INTO ROAD 1621 TO BAHLOKAZI HIGH SCHOOL. RETURN WITH THE SAME ROAD R621 FROM HAIGH SCHOOL VIA CHEMSFORD WATER WORKS. RETURN WITH THE SAME ROUTE FROM GIJIMA SCHOOL 1621, TURN RIGHT AT CHELMSFORD DAM. RETURN WITH THE SAME ROUTE TO NEWCASTLE APPROVED TAXI RANK.

12.18 2202BR2100F500057624 - MADADENI TO NEWCASTLE

> FROM P1 SECTION 7(P) PROCEED STRAIGHT TO KWAMAKHULUKHULU SUPERMARKET, TURN LEFT AT THE CORNER PROCEED STRAIGHT, TURN FROM P1 SECTION 7(P) PROCEED STRAIGHT TO KWAMAKHULUKHULU SUPERMARKET, TURN LEFT AT THE CORNER PROCEED STRAIGHT, TURN RIGHT ENGULUBENI OR KUSAKUSA ENTER M-SECTION 7, VIA EYAKHO SHOPPING COMPLEX PROCEED STRAIGHT VIA EKHAMDUZE STORE, TURN LEFT AT LOKOTHWAYO BRICK & TILE SUPPLY, TURN RIGHT AT EKHAMDUZEUQUOR STORE ENTER L SECTION PROCEED, STRAIGHT TURN RIGHT, AT INTERSECTION, ENTER ROAD BETWEEN SECTION 7 (LO AND SECTION 6, TURN LEFT PROCEED STRAIGHT, VIA AMAZULU HIGH SCHOOL, TURN LEFT AT EYETHU MOTORS SPARES. PROCEED STRAIGHT ON ROAD BETWEEN MADADENI HOSPITAL AND SECTION6, TURN LEFT AT ZENZELE SHOPPING CENTRE ENTER ROAD BETWEEN SECTION 5 MADADENI HOSPITAL, PROCEED STRAIGHT TURN RIGHT ENTER ROAD SECTION5 AND OPEN VELD, VIA CRIPPLE CENTRE, VIA CIRCUIT OFFICE, VIA AMAJUBA TECHNOLOGY CENTRE PROCEED STRAIGHT TURN LEFT, VIA AMAJUBA COLLEGE, VIA MAGISTRATES OFFICE, VIA MADADENI POLICE STATION PROCEED STRAIGHT ACROSS ROBOT, TURN RIGHT ON 1883 ROAD, TO NEWCASTLE, VIA MATUKUSA NEW SETTLEMENT, TURN RIGHT KEYWAY ROBOT ENTER ASIPPHE ROAD PROCEED STRAIGHT AT ROBOT INTO FARADAY STREET, VIA KADBRO VEHICLE TESTING ENTER HARDWICK STREET, TURN OR PROCEED STRAIGHT, VIA VLAM CRESCENT TURN RIGHT AT HARDWICK STREET, VIA KADBRO VEHICLE TESTING ENTER HARDWICK STREET, TURN OR PROCEED STRAIGHT, VIA VLAM CRESCENT TURN RIGHT AT HARDWICK STREET, TURN LEFT AT KIRKLAND STREET, TURN RIGHT AT VOORTREKKER STREET PROCEED STRAIGHT, TURN LEFT ALLEN STREET PROCEED STRAIGHT, TURN LEFT AT KIRKLAND STREET, TURN RIGHT AT VOORTREKKER STREET PROCEED STRAIGHT, TURN LEFT ALLEN STREET PROCEED STRAIGHT, TURN LEFT AT KIRKLAND STREET, TURN RIGHT AT VOORTREKKER STREET PROCEED STRAIGHT TERMINUS ENTER APPROVED NEWCASTLE TAXI RANK. RETURN SAME ROUTE TO P1 SECTION?

12.19 2100F52207I010057635 - NEWCASTLE TO MONDLO

2100F52207I010057635 - NEWCASTLE TO MONDLO
FROM APPROVED TAXI RANK IN NEWCASTLE PROCEED STRAIGHT ACROSS TERMINUS STREET INTO VOORTREKKER STREET, TURN LEFT AT
KIRKLAND STREET, TURN RIGHT AT ALLEN STREET PROCEED STRAIGHT, VIA ARBOR PARK SUBURB. TURN LEFT ENTER IM ROAD, TURN RIGHT INTO
P483 ROAD VIA OSIZWENI TO UTRECHT, TURN RIGHT AT UTRECHT ROAD INTERSECTION ENTER ROAD IS 4 ROAD. PROCEED STRAIGHT AT BLOOD
RIVER PROCEED STRAIGHT ACROSS R33 ROAD ENTER P54 ROAD TO NQUTHU, TURN LEFT AT KWAGRACE SHOPPING CENTRE PROCEED STRAIGHT ON THAT ROAD ENTER MONDLO. TURN LEFT TO MONDLO TAXI RANK. RETURN SAME ROUTE TO NEWCASTLE.



LGKZNG08-2022-MAY

REGION: ALL

2100F52207GY10057636 - NEWCASTLE TO NQUTU
FROM APPROVES TAXI RANK IN NEWCASTLE PROCEED STRAIGHT ACROSS TERMINUS STREET INTO VOORTREKKER STREET, TURN LEFT AT
KIRKLAND STREET, TURN RIGHT AT ALLEN STREET PROCEED STRAIGHT, VIA ARBOR PARK SUBURB, TURN LEFT ENTER MI ROAD THEN TURN RIGHT
INTO P483 ROAD VIA OSIZWENI ROAD TO UTRECHT, TURN RIGHT AT UTRECHT ROAD INTERSECTION ENTER M4 ROAD. PROCEED STRAIGHT AT
BLOOD RIVER CROSSROAD PROCEED ACROSS R33 ROAD ENTER P54 ROAD TO NQUTHU APPROVED TAXI RANK DESTINATION, RETURN SAME ROUTE
TO NEWCASTLE.

12.21

2202BQ2207J810057637 - NEWCASTLE TO PAULPIETERSBURG
FROM NEWCASTLE TAXI RANK, PROCEED STRAIGHT ACROSS TERMINUS STREET INTO VOORTREKKER STREET PROCEED STRAIGHT, TURN LEFT AT KIRKLAND STREET, TURN RIGHT AT ALLEN STREET PROCEED STRAIGHT VIA ARBOR PARK SUBURB, TURN LEFT ENTER N1 ROAD PROCEED STRAIGHT, TURN RIGHT INTO N483 VIA OSIZWENI TO UTRECHT, TURN RIGHT AT UTRECHT ROAD INTERSECTION ENTER N3 ROAD PROCEED STRAIGHT, TURN LEFT AT BLOOD RIVER ENTER N3 ROAD AND R34 PROCEED STRAIGHT TO VRYHEID, TURN LEFT AT STILWATER BP GARAGE PROCEED STRAIGHT ENTER R33 ROAD TO PAULPIETERSBURG TURN RIGHT AT KRUGER STREET PROCEED STRAIGHT ENTER PAULPIETERSBURG TAXI RANK. RETURN SAME ROUTE TO NEWCASTLE.

12.22
2202BQ2207J810057638 - FROM NEWCASTLE TAXI RANK, PROCEED STRAIGHT ACROSS TERMINUS STREET INTO VOORTREKKER STREET PROCEED STRAIGHT, TURN LEFT AT KIRKLAND STREET, TURN RIGHT AT ALLEN STREET PROCEED STRAIGHT VIA ARBOR PARK SUBURB, TURN LEFT ENTER N17 ROAD PROCEED STRAIGHT, TURN RIGHT INTO P483 VIA OSIZWENI TO UTRECHT, TURN RIGHT AT UTRECHT ROAD INTERSECTION ENTER R34 ROAD PROCEED STRAIGHT, TURN LEFT AT STILWATER BP GARAGE PROCEED STRAIGHT ENTER R33 ROAD TO PAUL PIETERSBURG TURN RIGHT AT KRUGER STREET PROCEED STRAIGHT ENTER R37 ROAD TO PAUL PIETERSBURG TURN RIGHT AT KRUGER STREET PROCEED STRAIGHT ENTER PAUL PIETERSBURG TAXI RANK. RETURN SAME ROUTE TO NEWCASTLE.

12.23 2202BQ2100HB10057641 - NEWCASTLE TO PONGOLA FROM NEWCASTLE TAY RANK PROCEED STRAIGHT ACROSS TERMINUS STREET TURN LEFT AT KIRKLAND STREET TURN RIGHT AT ALLEN STREET (MAIN STREET) PROCEED STRAIGHT TO ARBOR PARK SUBURB TURN LEFT ENTER N1 ROAD, PROCEED STRAIGHT TURN RIGHT INTO R483 TO OSIZWENI, UTRECHT TURN RIGHT AT UTRECHT ROAD INTERSECTION ENTER R34 ROAD PROCEED STRAIGHT TURN LEFT AT BLOODRIVER ROAD INTERSECTION ENTER R33 AND R34 PROCEED STRAIGHT TO STILWATER BP GARAGE TURN RIGHT AT CROSS ROAD BEFORE REACHING VRYHEID PROCEED ON R34 TO BHEKZULU TOWNSHIP ENTER R69 ROAD TO UUWSBURG TURN LEFT AT ROAD INTERSECTION ENTER R66 ROAD TO MAGUDU, TURN LEFT ENTER N2 ROAD PROCEED STRAIGHT ENTER PONGOLA TAXI RANK RETURN SAME ROUTE TO NEWCASTLE.

12.24 | 2202BR2100F500057611 - MADADENI TO NEWCASTLE

FROM KWAHOFINA ECANAN SECTION NEW SETTLEMENT HOUSING AND THE RIVERSIDE PROCEED STRAIGHT ON ROAD BETWEEN SECTION3 AND RIVERSIDE HOUSING AT FOUR WAY STOP PROCEED STRAIGHT VIA METHODIST CHURCH VIA SECTION CLINIC AND TAXI RANK, TURN RIGHT AT SECTION 1 RANK PROCEED STRAIGHT, TURN LEFT AT KUTHERAN CHURCH PROCEED STRAIGHT, TURN RIGHT EMBONGOLWENI CHURCH, VIA BP GARAGE, VIA AMAJUBA DISTRICT OFFICE IKHWEZI SECTION AND VIA SAPS STATION MADADENI AT ROBOT, TURN RIGHT TO INGAGANE INTERSECTION, TURN RIGHT AT THE ROBOT CROSSING INGAGANE RIVER VIA RAILWAY STATION MATUKUSA NEW TOWNSHIP AT KEYWAY MOTORS (MATUKUSA) ROBOT PROCEED STRAIGHT VIA RAILWAY STATION KARBOCHEM, TURN LEF ENTER ROAD N11 AND TURN RIGHT INTO ALLEN STREET TO NEWCASTLE, VIA ARBOR PARK TOWN HOUSES, PROCEED ON ALLEN STREET ENTER NEWCASTLE, TURN LEFT AT KIRKLAND STREET, TURN RIGHT AT VOORTREKKER STREET PROCEED STRAIGHT ACROSS TERMINUS STREET TAXI RANK. RETURN WITH THE SAME ROUTE TO MADADENI TOWNSHIP.

OR

TURN RIGHT AT KEYWAY MOTORS ROBOT INTO ALBERT WESSELS ROAD VIA EMABHODINI NEWCASTLE TEXTILE INDUSTRIES AND HEAVY ENGINEERING INDUSTRY. PROCEED STRAIGHT VIA ENGINE GARAGE. VIA FOUR WAY STOP PROCEED STRAIGHT, TURN RIGHT AT ROBOT VIA KARDBRO TESTING STATION, TURN RIGHT ENTER HARDWICK STREET, TURN LEFT AT KINGS HOTEL INTO HARDING STREET PROCEED STRAIGHT, TURN RIGHT AT BP GARAGE AND BRAD LOWS FURNISHERS, INTO ALLEN STREET PROCEED STRAIGHT, TURN LEFT AT KIRKLAND STREET, TURN RIGHT INTO VOORTREKKER STREET PROCEED STRAIGHT ACROSS TERMINUS STREET ENTER NEWCASTLE APPROVED TAXI RANK. RETURN WITH SAME ROUTE TO MADADENI TOWNSHIP.

12.5



2207I02207GY10052181 - MONDLO TO NQUTU

GAZETTE

LGKZNG08-2022-MAY

REGION: ALL

1)	Application Number: APP0140543	2)	Gazette Number: LGKZNG08-2022-MAY	
3)	Applicant: NG BUTHELEZI ID NO. 6412040226087 Association: MONDLO & DISTRICT TAXI OWNERS ASSOCIATION	4)	Applicant Address: PO BOX 611 EMONDLO KWAZULU-NATAL	
5)	Existing Licence Holder: NOT APPLICABLE ID NO. NOT APPLICABLE	6)	3105 Existing Licence Holder Address: NOT APPLICABLE	
7)	Type of application: NEW OPERATING LICENCE	8)	Operating Licence Number: LGKZN0803000128	
9)	Vehicle Type: MINIBUS	10)	1 X 15 (SEATED) + 0 (STANDING)	
11)	Region: ZULULAND			
12.1	2207I02207J500052179 - MONDLO TO VRYHEID			
	STARTING POINT: MONDLO TAXI RANK, TURN RIGHT TO3RD AVENUE, PROCEED TO P463, PICK UP PASSENGERS ON ALL WARDS, TURN LEFT TO R4, TURN RIGHT TO CRESCENT STREET, PASS MPOFINI SECONDARY SCHOOL, PASS VRYHEID STATION, PROCEED TO CHURCH STREET, DELIVERING PASSENGERS TO MASONS STREET, EAST STREET, HIGH STREET, PRESIDENT STREET, LANDROS STREET, DEPUTASIE STREET, WEST STREET, ENSTREET, PARK STREET, EDWARD STREET, BACK TO CHURCH STREET AND CROSS UTRECHT STREET, TURN RIGHT TO SHOPRITE TAXI RANK, SECO ROUTE ENTERING VRYHEID, FROM R34, PASS LAKE SIDE, PROCEEDED TO EAST CROSS SOUTH STREET, UITLANDER, HEREN, AFRIKANER, BOREN, MARKET STREET, UTRECHT TO VRYHEID HOSPITAL AND PRISON, BACK TO EAST STREET, TURN RIGHT TO HLOBANE STREET, SMALL STREET, LANDROS STREET, LEFT TO UTRECHT STREET, RIGHT SHOPRITE TAXI RANK, BACK TO MONDLO ALONG THE SAME ROUTE.			
12.2	2207I02207I000052182 - MONDLO TO NCOME PRISON			
	FROM MONDLO TAXI RANK, PICK UP PASSENGERS, TURN RIGHT TO3RD A P258, RIGHT P54, RIGHT TO D1311, OFF LOAD AND LOAD PASSENGERS, BA RIGHT TO R34, JOIN CHURCH STREET, LEFT TO LANDROS STREET, RIGHT PASSENGERS, RETURN TO MONDLO TAXI RANK, THE SAME ROUTE.	ACK TO F	54 TO BLOOD RIVER STORE, OFF LOAD AND LOAD PASSENGERS,	
12.3	2207I02207J500052183 - MVUZINI TO VRYHEID			
	FROM MVUZINI TAXI RANK, TURN LEFT TO UNNAMED DIRT ROAD, PASS E TO P463, PICKING UP PASSENGERS ON ALL MONDLO WARDS, LEFT TO R PASS VRYHEID STATION, PROCEED TO CHURCH STREET, RIGHT TO LAND THE SAME ROUTES.	4, RIGHT	TO CRESCENT STREET, PASS MPOFINI SECONDARY SCHOOL,	
12.4	2207I02207J500052184 - MONDLO TO MHLONGO FARM			
	FROM MONDLO TAXI RANK, PICK UP PASSENGERS, TURN RIGHT TO3RD AD238, CONTINUE TO MHLONGO FARM TAXI RANK, OFF LOAD AND LOAD PA			

STARTING POINT: MONDLO TAXI RANK, LEFT TO3RD AVENUE TO GOBINSIMBI, PROCEED TO P258, PASS KWAMANYATHI BOTTLE STORE, PASS NTABABOMVU, TURN LEFT TO P54, PROCEED TO NQUTU, TURN LEFT TO TAXI RANK, RETURN BACK WITH PASSENGERS THE SAME ROUTE.



LGKZNG08-2022-MAY

REGION: ALL

Application Number: APP0140545

Applicant: MS NTOMBELA ID NO. 5007165730086

3)

Association: KWAMNYANDU TAXI OWNERS ASSOCIATION

Existing Licence Holder: SL MKHULISE 5)

ID NO. 6702260360081

Gazette Number: LGKZNG08-2022-MAY 2)

4) **Applicant Address:**

HOUSE 0675 SECION P **UMLAZI DURBAN** 4066

Existing Licence Holder Address: P913 UMLAZI TOWNSHIP 6)

P O UMLAZI

Type of application: NORMAL TRANSFER 8)

Vehicle Type: MINIBUS

Region: NINGIZMU 2 11)

Operating Licence Number: LGKZN1203001208

10) 1 X 15 (SEATED) + 0 (STANDING)

12.1 2206QB21004R00049767 - UMLAZI SECTION Z TO DURBAN METRO

> FROM Z RANK JOIN ROAD 2403 TO PHASE 4.5.6.7.8, LEFT INTO ROAD 2456 INTO ROAD 2474 AND RETURN ALONG ROAD 2456, RIGHT INTO ROAD 2403, RIGHT INTO 107159, RIGHT INTO SOUTH SPINAL ROAD, TURN INTO (MR60), UMBUMBULU ROAD TO Y SECTION PHILANI AREA AND RETURN, TURN LEFT INTO MR60, RIGHT INTO ROAD 2103 U SECTION, TURN LEFT INTO ROAD 2108, RIGHT INTO MAYIBUYE DRIVE, TURN LEFT INTO GUM TREE CRESCENT, JOIN MAYIBUYE DRIVE AND PROCEED AS PER ROUTE5.

12.2 2206QB21004R00049768 - UMLAZI SECTION Z TO DURBAN METRO

> FROM Z RANK JOIN MKHIWANE STREET, LEFT INTO MAYIBUYE DRIVE, TURN RIGHT INTO ROAD1603, TURN RIGHT INTO UMDLEBE ROAD, RIGHT INTO BANANA ROAD, LEFT JOIN UMDLEBE ROAD, RIGHT INTO ROAD 1603 INTO ROAD 1703, 1702, UNIT 17, TURN RIGHT, JOIN MANGOSUTHU HIGHWAY AND PROCEED AS PER ROUTE 5.

12.3

2206QB21004R00049765 - UMLAZI SECTION Z TO DURBAN METRO FROM Z RANK, JOIN SPINAL ROAD, TURN RIGHT INTO SIMELNANE ROAD, TURN RIGHT INTO DINIZULU GROVE, TURN RIGHT INTO BHUBESI PLACE AA, TURN RIGHT INTO NGWENYA GROVE, TURN RIGHT INTO BOYI SIMELANE AVENUE, LEFT INTO MUGABE ROAD, LEFT INTO SOUTH SPINAL ROAD AND PROCEED AS PER ROUTE 5

12.4 2206QB21004R00049766 - UMLAZI SECTION Z TO DURBAN METRO

> FROM Z RANK, JOIN SOUTH SPINAL ROAD, TURN RIGHT INTO CHICAGO CRESCENT AA AND RETURN RIGHT INTO SOUTH SPINAL ROAD TO CC SECTION, SOUTH SPINAL ROAD, TURN INTO BHAMBATHA STREET, TURN INTO SHAKA CIRCLE (BB). TURN RIGHT INTO BHAMBATHA STREET, TURN LEFT INTO JEQE LN, TURN RIGHT INTO MAFUKUZELA STREET, TURN LEFT INTO MSQHOBOZA CRESCENT, TURN LEFT INTO MNYANDU ROAD, TURN RIGHT INTO NANDI ROAD, LEFT INTO MAFUKUZELA STREET, RIGHT INTO JEQE LN, LEFT INTO SOUTH SPINAL ROAD AND PROCEED AND PROCEED AS PER ROUTE 5.

125 2206QB21004R00049769 - UMLAZI SECTION Z TO DURBAN METRO

> 5.1. FROM Z RANK, JOIN SOUTH SPINAL ROAD, LEFT INTO ROAD 2631 INTO KING SENZANGAKHONA CLOSE AND RETURN RIGHT INTO SOUTH SPINAL ROAD, TURN RIGHT INTO ROAD 2403, INTO MAYIBUYE STREET, TURN LEFT INTO PHAMBILI ROAD, P SECTION, TURN RIGHT INTO MAYIBUYE DRIVE, TURN LEFT INTO ROAD 421 AND JOIN MANGOSUTHU HIGHWAY, V ROBOT, PASS EZIMBUZINI, PASS MSHIYENI HOSPITAL, PASS REUNION, JOIN \$80, JOIN M4 FREEWAY TO DURBAN INTO WEST STREET TO POINT ROAD, TURN LEFT INTO FIELD STREET, TURN LEFT INTO PINE STREET, ALONG KINGSGATE TO MARKET, TO RANK101/50 AND RETURN ALONG THE SAME ROUTE IN REVERSE.

> 5.2. FROM Z RANK JOIN MKHIWANE STREET, LEFT INTOMAYIBUYE DRIVE, TURN RIGHT INTO ROAD1603, INTOEPHRAIM MDALA INTO MAPHUMULO ROAD, RIGHT INTOMANGOSUTHU HIGHWAY TO SOUTH COAST ROAD PASS WEMA, MOBENI, CLAIRWOOD, LEFT INTO EDWIN SWALES VCDRIVE RIGHT INTO SARNIA ROAD, INTO UMBILO ROAD, RIGHTINTO BEREA ROAD, LEFT INTO WARWICK AVENUE, RIGHT INTO ALICE STREET, RIGHT INTO MARKET ROAD AND PROCEED TO MARKET RANK 101/50, AND RETURN.

> 5.3. FROM MANGOSUTHU HIGHWAY, RIGHT INTO ROAD NO.12 AND PROCEED TURNING LEFT INTO EZIMBUZINI TAXI RANK OR PROCEED JOINING OLD SOUTH COAST ROAD, RIGHT INTO SOUTH COAST ROAD, PROCEED TO JOIN M4 INKOSI ALBERTLUTHULI FREEWAY AND PROCEED TO RANK101/50.

5.4. FROM MANGOSUTHU HIGHWAY TURN LEFT INTO OFF RAMP "TO MSHIYENI HOSPITAL AND TURNING LEFT INTO AN ONRAMP TO MANGOSUTHU HIGHWAY INTO SOUTH COAST ROAD AND PROCEED TO THE M4 (INKOSI ALBERT LUTHULI FREEWAY). LEFT INTO MOORE ROAD OFF RAMP INTO WARWICK AVENUE, RIGHT INTO ALICE STREET, RIGHT INTO MARKET ROAD AND PROCEED TO RANKI01/50 ON MARKET ROAD.

5.5. FROM M4 RIGHT INTO WEST STREET INTO POINT ROAD, RIGHT "INTO BAY TERRACE, RIGHT INTO STANGER STREET, LEFT INTO ORDNANCE ROAD, INTO LEOPARD STREET, INTO WARWICK AVENUE, RIGHT INTO ALICE STREET, RIGHT INTO MARKET ROAD AND PROCEED TO RANKO1/50 ON MARKET ROAD AND RETURN SUBSTANTIALLY ALONG THE SAME ROUTE IN REVERSE.

5.6. FROM M4 LEFT INTO MOORE ROAD OFF RAMP INTO WARWICK "AVENUE, RIGHT INTO ALICE STREET, RIGHT INTO GREYSTREET, RIGHT INTO QUEEN STREET AND PROCEED TO RANK ON QUEEN OUTSIDE THE CATHEDRAL, RANK101 AND RETURN SUBSTANTIALLY ALONG THE SAME ROUTE IN



LGKZNG08-2022-MAY

REGION: ALL

Application Number: APP0140549

3) Applicant: SM MBONAMBI ID NO. 7207105559086

Association: KWAMNYANDU TAXI OWNERS ASSOCIATION

Existing Licence Holder: NOT APPLICABLE 5)

ID NO. NOT APPLICABLE

Vehicle Type: MINIBUS

Type of application: NEW OPERATING LICENCE

Region: NINGIZMU 2 11)

Gazette Number: LGKZNG08-2022-MAY 2)

Applicant Address: 4) **85 PEMBERTON ROAD** MONTCLAIR

Existing Licence Holder Address: 6) NOT APPLICABLE

8) Operating Licence Number: LGKZN1203000885

10) 1 X 15 (SEATED) + 0 (STANDING)

12.1 2206QB21004R00049767 - UMLAZI SECTION Z TO DURBAN METRO

> FROM Z RANK JOIN ROAD 2403 TO PHASE 4.5.6.7.8, LEFT INTO ROAD 2456 INTO ROAD 2474 AND RETURN ALONG ROAD 2456, RIGHT INTO ROAD 2403, RIGHT INTO 107159, RIGHT INTO SOUTH SPINAL ROAD, TURN INTO (MR60), UMBUMBULU ROAD TO Y SECTION PHILANI AREA AND RETURN, TURN LEFT INTO MR60, RIGHT INTO ROAD 2103 U SECTION, TURN LEFT INTO ROAD 2108, RIGHT INTO MAYIBUYE DRIVE, TURN LEFT INTO GUM TREE CRESCENT, JOIN MAYIBUYE DRIVE AND PROCEED AS PER ROUTE5.

12.2 2206QB21004R00049768 - UMLAZI SECTION Z TO DURBAN METRO

> FROM Z RANK JOIN MKHIWANE STREET, LEFT INTO MAYIBUYE DRIVE, TURN RIGHT INTO ROAD1603, TURN RIGHT INTO UMDLEBE ROAD, RIGHT INTO BANANA ROAD, LEFT JOIN UMDLEBE ROAD, RIGHT INTO ROAD 1603 INTO ROAD 1703, 1702, UNIT 17, TURN RIGHT, JOIN MANGOSUTHU HIGHWAY AND PROCEED AS PER ROUTE 5.

12.3

2206QB21004R00049765 - UMLAZI SECTION Z TO DURBAN METRO FROM Z RANK, JOIN SPINAL ROAD, TURN RIGHT INTO SIMELNANE ROAD, TURN RIGHT INTO DINIZULU GROVE, TURN RIGHT INTO BHUBESI PLACE AA, TURN RIGHT INTO NGWENYA GROVE, TURN RIGHT INTO BOYI SIMELANE AVENUE, LEFT INTO MUGABE ROAD, LEFT INTO SOUTH SPINAL ROAD AND PROCEED AS PER ROUTE 5

12.4 2206QB21004R00049766 - UMLAZI SECTION Z TO DURBAN METRO

> FROM Z RANK, JOIN SOUTH SPINAL ROAD, TURN RIGHT INTO CHICAGO CRESCENT AA AND RETURN RIGHT INTO SOUTH SPINAL ROAD TO CC SECTION, SOUTH SPINAL ROAD, TURN INTO BHAMBATHA STREET, TURN INTO SHAKA CIRCLE (BB). TURN RIGHT INTO BHAMBATHA STREET, TURN LEFT INTO JEQE LN, TURN RIGHT INTO MAFUKUZELA STREET, TURN LEFT INTO MSQHOBOZA CRESCENT, TURN LEFT INTO MNYANDU ROAD, TURN RIGHT INTO NANDI ROAD, LEFT INTO MAFUKUZELA STREET, RIGHT INTO JEQE LN, LEFT INTO SOUTH SPINAL ROAD AND PROCEED AND PROCEED AS PER ROUTE 5.

125 2206QB21004R00049769 - UMLAZI SECTION Z TO DURBAN METRO

> 5.1. FROM Z RANK, JOIN SOUTH SPINAL ROAD, LEFT INTO ROAD 2631 INTO KING SENZANGAKHONA CLOSE AND RETURN RIGHT INTO SOUTH SPINAL ROAD, TURN RIGHT INTO ROAD 2403, INTO MAYIBUYE STREET, TURN LEFT INTO PHAMBILI ROAD, P SECTION, TURN RIGHT INTO MAYIBUYE DRIVE, TURN LEFT INTO ROAD 421 AND JOIN MANGOSUTHU HIGHWAY, V ROBOT, PASS EZIMBUZINI, PASS MSHIYENI HOSPITAL, PASS REUNION, JOIN \$80, JOIN M4 FREEWAY TO DURBAN INTO WEST STREET TO POINT ROAD, TURN LEFT INTO FIELD STREET, TURN LEFT INTO PINE STREET, ALONG KINGSGATE TO MARKET, TO RANK101/50 AND RETURN ALONG THE SAME ROUTE IN REVERSE.

> 5.2. FROM Z RANK JOIN MKHIWANE STREET, LEFT INTOMAYIBUYE DRIVE, TURN RIGHT INTO ROAD1603, INTOEPHRAIM MDALA INTO MAPHUMULO ROAD, RIGHT INTOMANGOSUTHU HIGHWAY TO SOUTH COAST ROAD PASS WEMA, MOBENI, CLAIRWOOD, LEFT INTO EDWIN SWALES VCDRIVE RIGHT INTO SARNIA ROAD, INTO UMBILO ROAD, RIGHTINTO BEREA ROAD, LEFT INTO WARWICK AVENUE, RIGHT INTO ALICE STREET, RIGHT INTO MARKET ROAD AND PROCEED TO MARKET RANK 101/50, AND RETURN.

> 5.3. FROM MANGOSUTHU HIGHWAY, RIGHT INTO ROAD NO.12 AND PROCEED TURNING LEFT INTO EZIMBUZINI TAXI RANK OR PROCEED JOINING OLD SOUTH COAST ROAD, RIGHT INTO SOUTH COAST ROAD, PROCEED TO JOIN M4 INKOSI ALBERTLUTHULI FREEWAY AND PROCEED TO RANK101/50.

5.4. FROM MANGOSUTHU HIGHWAY TURN LEFT INTO OFF RAMP "TO MSHIYENI HOSPITAL AND TURNING LEFT INTO AN ONRAMP TO MANGOSUTHU HIGHWAY INTO SOUTH COAST ROAD AND PROCEED TO THE M4 (INKOSI ALBERT LUTHULI FREEWAY). LEFT INTO MOORE ROAD OFF RAMP INTO WARWICK AVENUE, RIGHT INTO ALICE STREET, RIGHT INTO MARKET ROAD AND PROCEED TO RANKI01/50 ON MARKET ROAD.

5.5. FROM M4 RIGHT INTO WEST STREET INTO POINT ROAD, RIGHT "INTO BAY TERRACE, RIGHT INTO STANGER STREET, LEFT INTO ORDNANCE ROAD, INTO LEOPARD STREET, INTO WARWICK AVENUE, RIGHT INTO ALICE STREET, RIGHT INTO MARKET ROAD AND PROCEED TO RANKO1/50 ON MARKET ROAD AND RETURN SUBSTANTIALLY ALONG THE SAME ROUTE IN REVERSE.

5.6. FROM M4 LEFT INTO MOORE ROAD OFF RAMP INTO WARWICK "AVENUE, RIGHT INTO ALICE STREET, RIGHT INTO GREYSTREET, RIGHT INTO QUEEN STREET AND PROCEED TO RANK ON QUEEN OUTSIDE THE CATHEDRAL, RANK101 AND RETURN SUBSTANTIALLY ALONG THE SAME ROUTE IN



LGKZNG08-2022-MAY

REGION: ALL

Application Number: APP0140550

Applicant: MR MCHUNU

3)

ID NO. 6609305512081
Association: ZAMUKUTHULA TAXI ASSOCIATION

Existing Licence Holder: NOT APPLICABLE **ID NO.** NOT APPLICABLE 5)

7)

Vehicle Type: MINIBUS 9)

Type of application: NEW OPERATING LICENCE

Region: UGU-OGWINI 11)

2) Gazette Number: LGKZNG08-2022-MAY

4) **Applicant Address:** OSHABENI LOCATION WARD 04 PORT SHEPSTONE 4240

Existing Licence Holder Address: 6)

NOT APPLICABLE

Operating Licence Number: NOTAVAILABLE 8)

1 X 15 (SEATED) + 0 (STANDING) 10)

2100HE2100HE00142971 - ASSISI TO PORT SHEPSTONE

FROM ASSISI TAXI RANK, TURN LEFT ONTO ST FAITHS ROAD PROCEED ALONG ST FAITHS ROAD TOWARDS PORT SHEPSTONE, TURN RIGHT ONTO BOSTON DRIFT ROAD CROSS UMZIMKHULU RIVER, TURN LEFT TO KOIN UMZIMKHULU SUGAR MILL ROAD TOWARDS PORT SHEPSTONE TAXI AN BACK.STOPPING POINTS:FROM ASSISI TAXI RANK MGOLOMI TURN LEFT ONTO ST FAITHS ROAD, PICKING UP AND DROPPING OF PASSENGERS IN THE FOLLOWING AREAS: ASSISI, MANGQUZUKA SCHOOL, KWAMAVUNGUZA, CHIEF ROAD, MPAKAMENI, KWA MCHUNU, VUSHABA, GREENSIDE ESILENCERI, MPONGWANE ZULU, STINI, SHESHISA, MAKHOWENI, TURN LEFT MASIDAWANE, LOUISIANA, THANELA, EBRIDGINI, ESIIBHANANENI, EZIMBALINI, PORT SHEPSTONE, AN BACK.ALTERNATIVE: ASSISI TAXI RANK TO PORT SHEPSTONE VIA MARBURGFROM ASSISI TAXI RANK, TURN LEFT ONTO ST FAITHS ROAD PROCEED ALONG WITH ST FAITHS ROAD TOWARDS PORT SHEPSTONE, TUN RIGHT ONTO BOSTON DRIFT ACROSS UMZIMKHULU RIVER TURN RIGHT TO JOIN UMZIMKHULU SUGAR MILL ROAD TOWARDS MARBURG, TURN LEFT ONTO 12 MAIN HARING ROAD, PROCEED TOWARDS PORT SHEPSTONE, TURN LEFT PASS BYTE GARAGE, TAJ HOTEL, TURN LEFT ONTO PORT SHEPSTONE TAXI RANK AND BACK.STOPPING POINTS:FROM ASSISI TAXI RANK MGOLOMI TURN LEFT ONTO ST FAITHS ROAD, PICKING UP AND DROPPING OF PASSENGERS IN THE FOLLOWING AREAS: ASSISI, MANGQUZUKA SCHOOL, KWAMAVUNGUZA, CHIEF ROAD, MPAKAMENI, KWA MCHUNU, VUSHABA, GREENSIDE ESILENCENI, MPONGWANE ZULU, STINI, SHESHISA, MAKHOWENI, TURN LEFT MASIDAWANE, LOUISIANA, THANELA, EBRIDGINI, EMSHININI, EMTHINI, PROTEA PARK, MARBURG (TAXI RANK), BYTE GARAGE, MBANGO VALLEY, TAJ HOTEL, PORT SHEPSTONE TAXI RANK AND BACK.

3)



GAZETTE

LGKZNG08-2022-MAY

REGION: ALL

1) Application Number: APP0140557

Applicant: MI MWANDLA ID NO. 8707216092082

Association: ST WENDOLINS KLAARWATER TAXI OWNERS ASS.

5) Existing Licence Holder: N C MHLANZI

ID NO. 9304245155087

2) Gazette Number: LGKZNG08-2022-MAY

4) Applicant Address: 12009 DLABAZANA ROAD ST WENDOLINS

6) Existing Licence Holder Address: 75 ST WENDOLINS

MARIANHILL PINETOWN 3610

Operating Licence Number: LGKZN1503001993

10) 1 X 15 (SEATED) + 0 (STANDING)

7) Type of application: NORMAL TRANSFER

9) Vehicle Type: MINIBUS11) Region: DURBAN WEST

12.1 2206R62206RK00051171 - ST WENDOLINS TO PINETOWN

FROM APPROVED TAXI RANK IN ST WENDOLINS TURN RIGHT INTO MI (RICHMOND ROAD) TURN LEFT INTO ABBOT FRANCIS ROAD, TURN RIGHT INTO HOSPITAL ROAD, LEFT INTO MARIANHILL HOSPITAL TAXI RANK AND BACK INTO HOSPITAL ROAD, TURN LEFT INTO ABBOT FRANCIS ROAD, TURN LEFT INTO MI (RICHMOND ROAD) TURN LEFT INTO WESTMEAD ROAD, TURN RIGHT INTO CIRCUIT ROAD, TURN RIGHT INTO CLARK ROAD, TURN RIGHT INTO ANDERSON ROAD STRAIGHT INTO ANDERSON ROAD STRAIGHT INTO ANDERSON ROAD STRAIGHT INTO ANDERSON ROAD STRAIGHT INTO ANDERSON TOST WENDOLINS TAXI RANK.

FROM ST WENDOLINS TAXI RANK ALONG KLAARWATER ROAD TO KLAARWATER, TURN RIGHT INTO INTAKE ROAD, TURN LEFT INTO MI (RICHMOND ROAD), TURN LEFT INTO ABBOT FRANCIS ROAD, TURN RIGHT INTO HOSPITAL ROAD, LEFT INTO MARIANHILL HOSPITAL TAXI RANK AND BACK INTO HOSPITAL ROAD, TURN LEFT INTO ABBOT FRANCIS ROAD, TURN LEFT INTO MI (RICHMOND ROAD) TURN LEFT INTO WESTMEAD ROAD, TURN RIGHT INTO CIRCUIT ROAD, TURN RIGHT INTO CLARK ROAD, TURN RIGHT INTO ALEXANDER ROAD, TURN LEFT INTO MI (RICHMOND ROAD) BECOMING OLD MAIN ROAD, TURN RIGHT INTO ANDERSON ROAD STRAIGHT INTO ANDERSON TAXI RANK AND BACK TO KLAARWATER TAXI RANK AND ST WENDOLINS TAXI RANK.

FROM ST WENDOLINS TAXI RANK INTO KLAARWATER ROAD, RIGHT INTO DERMAT ROAD TO LUGANDA, TURN LEFT INTO INTAKE ROAD, TURN LEFT INTO M1 (RICHMOND ROAD), TURN LEFT INTO ABBOT FRANCIS ROAD, TURN RIGHT INTO HOSPITAL ROAD, LEFT INTO M2RIANHILL HOSPITAL TAXI RANK AND BACK INTO HOSPITAL ROAD, TURN LEFT INTO M2RIANHILL HOSPITAL TAXI REST INTO M2RIANHILL HOSPITAL TAXI REST INTO M2RIANHILL HOSPITAL TAXI REST INTO M2RIANHILL HOSPITAL TAXI ROAD, TURN LEFT INTO M2RICHMOND ROAD) TURN RIGHT INTO CHECK ROAD, TURN RIGHT INTO ANDERSON TOAD STRAIGHT INTO ANDERSON TAXI RANK AND BACK INTO LUGAND TAXI RANK KLAARWATER TAXI RANK AND ST WENDOLINS TAXI RANK.

FROM ST WENDOLINS TAXI RANK TO WELDEDATCH WEST INTO DERMAT ROAD TURN RIGHT TO THORNTREE AVENUE JOINING SAVANNA DRIVE, TURN LEFT INTO M1 (RICHMOND ROAD) TURN LEFT INTO ABBOT FRANCIS ROAD, TURN RIGHT INTO HOSPITAL ROAD, LEFT INTO MARIANHILL HOSPITAL TAX RANK AND BACK INTO HOSPITAL ROAD, TURN LEFT INTO ABBOT FRANCIS ROAD, TURN LEFT INTO M (RICHMOND ROAD) TURN LEFT INTO WESTMEAD ROAD, TURN RIGHT INTO CLARK ROAD, TURN RIGHT INTO ALEXANDER ROAD, TURN LEFT INTO M1 (RICHMOND ROAD) BECOMING OLD MAIN ROAD.

12.2 2206R621004R00048151 - ST WENDOLINS - DURBAN VIA JACOBS

FROM ST WENDOLINS TAXI RANK TO WELBEDATCH WEST INTO DERMAR ROAD TURN RIGHT INTO THORNTREE AVENUE JOINING SAVANNA DRIVE, TURN RIGHT INTO M1 (HIGGINSON HIGHWAY), TURN LEFT INTO SOUTH COAST ROAD (R102) TURN LEFT INTO BARRIER LANE, TURN LEFT INTO QUALITY STREET, TURN RIGHT INTO M4 PROCEED TO DURBAN, TURN LEFT INTO SMITH STREET, TURN RIGHT INTO WARWICK AVENUE TAXI RANK NO.107 WARWICK AVENUE AND RETURN TO ST WENDOLINS TAXI RANK.

12.3 2206R62209WC00048152 - ST WENDOLINS TO ISIPINGO

FROM ST WENDOLINS TAXI RANK TO WELBEDACTH WEST INTO DERMAT ROAD TURN RIGHT INTO THORNTREE AVENUE JOINING SAVANNA DRIVE, TURN RIGHT INTO M1 (HIGGINSON HIGHWAY), TURN LEFT INTO SOUTH COAST ROAD (R102) TURN LEFT INTO PRINCE MCWAYIZENI DRIVE, LEFT INTO OLD MAIN ROAD (M35), RIGHT ALEXANDER AVENUE INTO TAXI RANK AND BACK TO WELBEDATCH WEST AND ST WENDOLINS TAXI RANK.

12.4 2206R621004R00048150 - ST WENDOLINS TO DURBAN

2.1 FROM APPROVED TAXI RANK IN ST WENDOLINS, TURN RIGHT INTO MI (RICHMOND ROAD) TURN RIGHT INTO N3 TURN LEFT INTO OLD DUCHT ROAD, TURN RIGHT INTO MARKET ROAD, RIGHT INTO SERVICE ROAD BEHIND ENGLISH MARKET, RIGHT INTO WARWICK AVENUE RANK NO107 AND RETURN.

2.2 FROM ST WENDOLINS TAXI RANK ALONG KLAARWATER ROAD TO KLAARWATER, TURN LEFT INTO M (RICHMOND ROAD) TURN RIGHT INTO N3
TURN LEFT INTO OLD DUTCH ROAD, JOINING ALICE STREET TURN RIGHT INTO SOLDIERS WAY, RIGHT INTO PINE STREET, TURN RIGHT INTO RUSSEL
STREET, TURN LEFT INTO LEOPOLD STREET, LEFT MARKET ROAD, RIGHT SERVICE ROAD TO ENGLISH MARKET, RIGHT INTO WARWICK AVENUE RANK
NO.107 AND BACK TO KLAARWATER AND ST WENDOLINS TAXI RANK.

2.3 FROM ST WENDOLINS TAXI RANK ALONG KLAARWATER ROAD, DERMAT ROAD TO LUGANDA, TURN LEFT INTO INTAKE ROAD, TURN LEFT MITURN RIGHT INTO N3, TURN LEFT INTO OLD DUTCH ROAD, RIGHT MARKET ROAD, RIGHT SERVICE ROAD BEHIND ENGLISH MARKET, TURN LEFT INTO WARWICK PLACE PROCEED TO TAXI RANK NO.107 AND BACK TO LUGANDA AND ST WENDOLINS TAXI RANK.

2.4 FROM ST WENDOLINS TAXI RANK TO WELBEDATCH WEST INTO DERMAT ROAD TO LUGANDA TURN RIGHT INTO THORNTREE AVENUE JOINING SAVANNA DRIVE, TURN RIGHT INTO MI, TURN LEFT INTO HANS DETTMAN HIGHWAY (MB4) INTO LIMPUS ROAD, LEFT INTO (M5) UNDERWOOD ROAD, TURN RIGHT INTO STAPLETON ROAD, TURN RIGHT M13, TURN LEFT INTO N3, TURN LEFT INTO OLD DUTCH ROAD, RIGHT MARKET ROAD, RIGHT SERVICE ROAD BEHIND ENGLISH MARKET, RIGHT INTO WARWICK AVENUE TAXI RANK NO107 AND BACK TO WELBEDATCH WEST AND ST WENDOLINS TAXI RANK.



LGKZNG08-2022-MAY REGION: ALL

4	Application Number ADD0440550		Gazette Number: LGKZNG08-2022-MAY	
1)	Application Number: APP0140559	2)		
3)	Applicant: PZ CELE	4)	Applicant Address:	
	ID NO. 7001017044083 Association: IZINGOLWENI TAXI OWNERS ASSOCIATION		PO BOX 1628 IZINGOLWENI	
	ASSOCIATION TAX OWNERS ASSOCIATION		ZINGOLWENI	
			4260	
5)	Existing Licence Holder: NOT APPLICABLE	6)	Existing Licence Holder Address:	
	ID NO. NOT APPLICABLE		NOT APPLICABLE	
7)	Type of application: NEW OPERATING LICENCE	8)	Operating Licence Number: NOTAVAILABLE	
9)	Vehicle Type: MINIBUS	10)	1 X 15 (SEATED) + 0 (STANDING)	
11)	Region: UGU-OGWINI			
12.1	21008S21004R10050684 - IZINGOLWENI TO DURBAN			
	FROM APPROVED TAXI RANK IN IZINGOLWENI, TURN LEFT INTO N2-22, AND RANK. OFFLOAD, LOAD AND RETURN ALONG THE FORWARD ROUTE IN REV		EFT INTO M4. PROCEED ALONG M4 TO DURBAN APPROVED TAXI	
12.2	21008S21008S00050687 - IZINGOLWENI TO EDEN STORE			
	FROM IZINGOLWENI TAXI RANK TAKE 1284 TO EDEN STORE APPROVED TAXI RANK. OFFLOAD, LOAD AND RETURN ALONG THE FORWARD ROUTE IN REVERSE.			
12.3	21008S21008S00050709 - IZINGOLWENI RURAL TO HARDING			
	FROM IZINGOLWENI TAXI RANK TURN LEFT TO N2-22.PROCEED ALONG N2-22 INTO HARDING TAXI RANK.OFFLOAD, LOAD AND RETURN ALONG THE FORWARD ROUTE IN REVERSE.			
12.4	21008S21008S00050719 - IZINGOLWENI TO MARGATE			
	FROM IZINGOLWENI TAXI RANK TAKE P284 AND TURN LEFT TO P732 AND ST	RAIGHT	TO MARGATE TAXI RANK AND RETURN ALONG THE SAME ROUTE.	
12.5	21008S21008S00050732 - FROM IZINGOLWENI TAXI RANK TAKE P284, TURN LEFT TO P57 ROAD AND INTO BIZANA TAXI RANK. OFFLOAD, LOAD AND RETURN ALONG THE FORWARD ROUTE IN REVERSE.			
12.6 21008S21008S00050736 - IZINGOLWENI TO ORIBI FLATS				
	FROM IZINGOLWENI TAXI RANK TURN TO N2-22 ORIBI FLATS AND RETURN A	ALONG T	HE SAME ROUTE.	
12.7	21008S21008S00050769 - IZINGOLWENI TO THONJENI / MAHLABATHINI.			
	FROM IZINGOLWENI TAXI RANK, TURN LEFT TO N2-22, TURN RIGHT TO D860	то тно	NJENI / MAHLABATHINI AND RETURN ALONG THE SAME ROUTE.	
12.8	21008S21008S00050773 - IZINGOLWENI TO THUNGWA TAXI RANK.			
	FROM IZINGOLWENI TAXI RANK TURN LEFT TO N2-22, TURN RIGHT TO D108 FORWARD ROUTE IN REVERSE.	4 TO TH	JNGWA TAXI RANK. OFFLOAD, LOAD AND RETURN ALONG THE	
12.9	21008S2100HE10050765 - IZINGOLWENI TO PORT SHEPSTONE TAXI RANK.			
	FROM IZINGOLWENI TAXI RANK TAKE P284, THEN TURN LEFT TO N2-22 STR. THE SAME ROUTE.	AIGHT T	HROUGH TO PORT SHEPSTONE TAXI RANK AND RETURN ALONG	
12.10				
	FROM APPROVED TAXI RANK IN IZINGOLWENI TURN RIGHT INTO 1284,INTO RETURN ALONG THE FORWARD ROUTE IN REVERSE.	N2,TUR	N LEFT INTO P58, TO CHIBINI TAXI RANK. OFF LOAD, LOAD AND	
12.11 2209WC2209WC00050609 - IZINGOLWENI TO GCILIMA BAMBULA				
	FROM APPROVED TAXI RANK IN IZINGOLWENI, INTO P284, PROCEED ALONG P732 ROAD TO GCILIMA TAXI RANK, OFFLOAD, LOAD AND RETURN ALONG			
12.12	KZPRERC2709712 - FROM OSIZWENI TAXI RANK OB1 STREET LEFT INTO P4 NEWCASTLE MALL TAXI RANK AND RETURN.	83,TURN	LEFT JOINING N11 ROAD,TURN RIGHT ALLEN STREET,TURN TO	

3)



GAZETTE

LGKZNG08-2022-MAY

REGION: ALL

Application Number: APP0140569

Applicant: AB MVUNDLA ID NO. 6510095453082

Association: GAMALAKHE TAXI OWNERS ASSOCIATION

Existing Licence Holder: NOT APPLICABLE 5)

ID NO. NOT APPLICABLE

Type of application: NEW OPERATING LICENCE

Vehicle Type: MINIBUS

Region: UGU-OGWINI 11)

Gazette Number: LGKZNG08-2022-MAY 2)

Applicant Address: 4) 146 IZOTSHA PORT SHEPSTONE

Existing Licence Holder Address: 6)

NOT APPLICABLE

8) Operating Licence Number: LGKZN1003000313

10) 1 X 15 (SEATED) + 0 (STANDING)

12.1 2206EX2206EZ00055111 - GAMALAKHE TO MARGATE.

> FROM GAMALAKHE TAXI RANK, TURN RIGHT INTO BUSHVALE ROAD, TURN LEFT INTO BOBBY LOCK, TURN RIGHT INTO TEDDER ROAD AND BACK, TURN LEFT ONTO LOUIS BOTHA AVENUE, TURN RIGHT INTO BOBBY LOCK, TURN, RIGHT TO TEDDER NOAD AND BACK, TURN LEFT ONTO LOUIS BOTHA AVENUE, TURN RIGHT INTO BOBBY LOCK, TURN, RIGHT ONTO LINKS ROAD, TURN RIGHT ONTO ROOSEVELDT ROAD, PASS SEASLOPES, PROCEED TO WARTSKI DRIVE, THROUGH ERASMUS ROAD, TURN RIGHT ONTO MARINE DRIVE, PROCEED TO RE20 THROUGH TO MARINE DRIVE, TURN RIGHT ONTO RIO2, TURN LEFT ONTO BAZLEY STREET, TURN LEFT ONTO REYNOLD STREET, TURN LEFT ONTO DENNIS SHEPSTONE STREET AND BACK, TURN LEFT ONTO RYDER STREET, TURN RIGHT ONTO BESCOMBE STREET, TURN LEFT ONTO REYNOLD, TURN LEFT ONTO MBANGO VALLEY ROAD AND BACK TO ALBERSVILLE ROAD, TURN LEFT ONTO UMZIMKHULU SUGAR MILL ROAD PROCEED TO MARBURG, TURN RIGHT ONTO R102 AND BACK, TURN LEFT ONTO MAIN HARDING ROAD OR PROCEED TO R102 AND BACK TO PORT SHEPSTONE.

FROM GAMALAKHE TOWNSHIP, INKULU, QINABOUT, ESIGEDLENI, EMQOLOMBENI, ESIKHALENI, THEMBALIHLE AND KWAXABA TO MARGATE, PICKING UP AND DROPPING OFF PASSENGERS IN THE FOLLOWING AREA: MARGATE EXTENSION3&7, EZINSIMBI/ LUSTRE PLATING, MARGATE PRIVATE HOSPITAL MARGATE SPORT SCHOOL, MARGATE PRE-PRIMARY SCHOOL, MARGATE PRIMARY SCHOOL, SOUTH COAST ACADEMY, MARGATE POLICE STATION, VILLAGE OF HAPPINESS, CHECKERS, PICK N PAY, SHOPRITE CHECKERS, KWAMALANDELA, KWAGXAGXA, ENKONGWENI, MANABA, EZINYONINI, IVUNGU, IKOMITI ST MICHAEL'S SURF BAY, SHELLY BEACH, MYOLA BEACH TERMINUS, OLD MAC DONALD, DRIVE-IN, DAWN VIEW, NASH SERVICE STATION, PORT SHEPSTONE / ESAVIDI TECHNICAL COLLEGE, OGWINI REGIONAL OFFICE, OSLO BEACH, ZEBRA/MBANGO VALLEY, PICK 'N PAY, PORT SHEPSTONE PROVINCIAL HOSPITAL, PORT SHEPSTONE POST OFFICE, SHOPRITE CHECKERS IN PORT SHEPSTONE TOWN, PORT SHEPSTONE HIGH SCHOOL, PORT SHEPSTONE JUNIOR PRIMARY SCHOOL, PORT SHEPSTONE SENIOR PRIMARY, SUID-NATAL HOERSKOOL, PORT SHEPSTONE PRIMARY SCHOOL, PORT SHEPSTONE SECONDARY SCHOOL, JAHINUDU PRIMARY SCHOLL, MARBURG SECONDARY SCHOOL MARBURG PRIMARY SCHOOL MORE I WOOD PRIMARY SCHOOL MARBURG PRIMARY PRIM SILLE A STATE A STATE OF THE STATE OF THE SECONDARY SCHOOL, MAININDU PRIMARY SCHOLL, MARBURG SECONDARY SCHOOL, MARBURG PRIMARY SCHOOL AND SUID-NATAL PRIMERE SKOOL, AND BACK.

12.2 2206EX2206EZ00056417 - GAMALAKHE VIA MARGATE VIA IVUNGU/ST MICHAEL/SHELLY BEACH/IZOTSHA ROUTE DESCRIPTION

FROM GAMALAKHE TOWNSHIP OUR TAXIS PROCEED ONTO LAMALIA STRAIGHT TO ST MICHAEL'S, TURN LEFT ONTO MARINE DRIVE, PAST SURF BAY, ESKOM, SHELLY BEACH AND BACK STILL USING MARINE DRIVE, TURN LEFT INTO MARGATE TOWN, TURN RIGHT ONTO ERASMUS ROAD, PROCEED TC WARSTKI DRIVE ONTO ROOSEVELDT STREET PICKING UP AND DROPPING OF PASSENGERS, PROCEED ONTO TEDDER STREET, ACROSS BOBBY LOCK AND BACK, USING THE SAME ROUTE AS MENTIONED - ABOVE BACK TO GAMALAKHE TOWNSHIP.STOPPING POINTS: MARGATE - GAMALKHE ASSOCIATION'S TAXIS PICK UP AND DROP OFF PASSENGERS FROM GAMALAKHE TOWNSHIP, INKULU, THEMBALIHLE, EMQOLOMBENI, ENSAMUWINI, QIMAABOUT, ESIGEDLENI, KWAXABA, ST MICHAELS, SHELLY BEACH, IVUNGU EZINYONINI, MANABA, ENKONGWENI, MARGATEIN TOWN, VILLAGE OF HAPPINESS, MARGATE PRIVATE HOSPITAL, MARGATE SPORT SCHOOL, MARGATE PRE-PRIMARY, MARGATE PRIMARY, SOUTH COAST ACADEMY, AND EZINSIMBINI, LUSTRE PLATING OR VIA ZOTSHA USING BUSHYVALE ROAD ZOTSHA, TURN RIGHT ONTO R9, IE SHELLY BEACH, JOIN MARINE DRIVE TO MARGATE

12.3 2206EX22067A00056418 - GAMALAKHE VIA MARGATE TO PORT SHEPSTONE ROUTE DESCRIPTION

MARGATE - GAMALAKHE TAXI OWNERS ASSOCIATION TAXIS FROM THEIR PICK UP POINT IN MARGATE TOWN PICK UP PASSENGERS FROM MARGATE USING MARINE DRIVE, TURN RIGHT ONTO EXAMDER NOAD, PROCEED TO WARSTKI DRIVE, ROOSEVELDT STREET, TURN RIGHT ONTO ALEXANDER ROAD, TURN RIGHT ONTO TEDDER STREET, PROCEED TO LOUIS BOTHA AVENUE, LINKS ROAD, BOBBY LOCK AND BACK TO PETER ROAD, PROCEED TO ROOSEVELDT STREET, WARSTKI DRIVE, TURN LEFT ONTO RE20, PROCEED TO MARINE DRIVE, TURN RIGHT ONTO RIO2, TURN LEFT ONTO BAZLEY STREET, TURN RIGHT ONTO CONNER STREET, TURN LEFT ONTO RE20, PROCEED TO MARINE DRIVE, TURN RIGHT ONTO RIO2, TURN LEFT ONTO BAZLEY STREET, TURN RIGHT ONTO CONNER STREET, TURN LEFT ONTO REYNOLD STREET, TURN LEFT ONTO DENNIS SHEPSTONE STREET, AND BACK TO REYNOLD STREET, TURN LEFT ONTO MARGATE USING THE SAME ROUTE AS MENTIONED ABOVE. STOPPING POINTS: OUR TAXIS FROM OUR PICK UP POINTS IN MARGATE PICK UP AND DROP OFF PASSENGERS FROM THE FOLLOWING AREAS: CHECKERS, PRIDE AND PRIDE, MARGATE TOWN, MARGATE POLICE STATION, PICK "IN PAY, SHOPRITE CHECKERS, MARGATE SPORTS SCHOOL, MARGATE PRE- PRIMARY, VILLAGE OF HAPPINESS, MARGATE PRIVATE HOSPITAL, EXTENSION&7, MARGATE AIRPORT, EZIMSIMBINI, LUSTRE PLATINU, KWAMALANDELA, KWAGXAGXA, SOUTH COAST ACADEMY, ENKONGWENI, MANABA, EZINYOWINI, KOMITI, ST MICHAEL'S, SURF BAY, ESKOM, SHELLY BEACH, MYOLA, BEACH TERMINUS, DRIVE INN, DAWN VIEWOLD MAC DONALD, NASH SERVICE STATION, PORT SHEPSTONE/ESYIDI TECHNICAL COLLEGE, DUWINI REGIONAL OFFICE, OSLO BEACH, IZERAU MIBAUGO VALLEY, PICK N'PAY, PORT SHEPSTONE HIGS SCHOOL, PORT SHEPSTONE SENIOR PRIMARY, SUID NATAL HOER SKOOL, PORT SHEPSTONE SENIOR PRIMARY, SUID NATAL HOER SKOOL, PORT SHEPSTONE SENIOR PRIMARY, PORT SHEPSTONE SECONDARY, JAIHINDU, MARBURG PRIMARY, MERLEWOOD PRIMARY, MERLEWOOD PREMARY, MERLEWOOD PREMARY, MERLEWOOD SECONDARY, MARBURG SECONDARY, AND BACK TO MARGATE USING THE ABOVE MENTIONED ROUTE. DECISION: APPROVED. ABOVE MENTIONED ROUTE DECISION: APPROVED

12.4 2206EX22067A00055114 - GAMALAKHE TO PORT SHEPSTONE VIA SHELLY BEACH ROUTE DESRIPTION:

FROM GAMALAKHE TOWNSHIP, OUR TAXIS PROCEED STRAIGHT TO ST MICHAELS USING KNOX GORE ROAD, TURN LEFT ONTO MARINE DRIVE, PROCEED TO R620, TURN RIGHT ONTO R012, TURN LEFT ONTO BAZLEY STREET, TURN RIGHT ONTO REYNOLD STREET, TURN LEFT ONTO DENNIS SHEPSTONE STREET AND BACK, TURN LEFT ONTO RYDER STREET, TURN LEFT ONTO BAZLEY STREET, TURN LEFT ONTO REYNOLD STREET, TURN LEFT ONTO MBANGO VALLEY AND BACK, TURN LEFT ONTO ALBERVILLE ROAD, TURN LEFT ONTO UMZIMKHULU SUGAR MILL ROAD /OLD DURBAN ROAD, TURN RIGHT ONTO N2 AND BACK TO R102, TURN LEFT ONTO MAIN HARDING THROUGH ESCOMBE STREET, TURN RIGHT ONTO REYNOLD STREET OR STRAIGHT TO AIKEN STREET, TURN RIGHT ONTO R102/ N2,TURN LEFT ONTO R620 BACK TO GAMALAKHE USING THE ROUTE MENTIONED ABOVE.

STOPPING POINTS.

FROM GAMALAKHE TOWNSHIP, INKULU, EMQOLOMBENI, QINABOUT, ESIGEDLENI, KWAXABA AND THEMBELIHLE PICKING AND DROPPING OFF PASSENGERS IN THE FOLLOWING AREA:- ST MICHAELS, SURF BAY, MYOLA, BEAXH TERMINUS, DAWN VIEW, OLD MAC DONALD, SHELLY BEACH, DRIVE IN NASH SERVICE STATION, ESAVIDI TECHNICAL COLLEGE, ZEBRA-MBANGO VALLEY, OGWINI REGIONAL OFFICE, PICKS PAY, PORT SHEPSTONE PROVINCIAL HOSPITAL, PORT SHEPSTONE PIGH SCHOOL, PORT SHEPSTONE HIGH SCHOOL, PORT SHEPSTONE PIGH SCHOOL, PORT SHEPSTONE PRIMARY, PORT SHEPSTONE SECONDARY, SCHOOL, JAI HINDU PRIMARY, R.A. ENGAR PRIMARY, MARBURG PRIMARY, MERLEWOOD PRIMARY, MERLEWOOD SECONDARY, MARBURG SECONDARY, MERLEWOOD PRIMARY, AND MERLEWOOD PRE-PRIMARY SCHOOL. DECISION: APPROVED.



LGKZNG08-2022-MAY

REGION: ALL

2206EX22067A00056412 - GAMALAKHE TO PORT SHEPSTONE ROUTE DESCRIPTION:

FROM GAMALAKHE TOWNSHIP, TURN LEFT ONTO IZOTSHA/ OLD MAIN BUSHVALE ROAD, TURN RIGHT ONTO RO2, TURN LEFT ONTO MAIN HARDING ROAD TO ESCOMBE STREET, TURN RIGHT ONTO AIKEN STREET, TURN LEFT ONTO REYNOLD STREET, TURN LEFT ONTO BAZLEY STREET, TURN RIGHT ONTO DESCOMBE STREET, TURN RIGHT ONTO AIKEN STREET, TURN LEFT ONTO REYNOLD STREET, TURN LEFT ONTO BAZLEY STREET, TURN RIGHT ONTO REZO, TURN LEFT ONTO MARINE DRIVE, TURN LEFT TO MARGATE TOWN, TURN RIGHT ONTO ERASMUS ROAD, PROCEED ONTO WARTSKI DRIVE, PROCEED TO ROOSEVELDT ROAD, TURN LEFT ONTO TEDDER ROAD AND BACK, TURN LEFT ONTO BOBBY LOCK ROAD, TURN ONTO LOUIS BOTH AVENUE, TURN LEFT ONTO LINKS ROAD, TURN LEFT ONTO EDBER ROAD, AND TURN RIGHT ONTO BUSHVALE ROAD TO REOM BOBBY LOCK ROAD TURN RIGHT TO LINKS ROAD, TO TEDDER ROAD, PROCEED TO ALEXANDER ROAD, TURN LEFT ONTO BUSHVALE ROAD TO GAMALAKHE OR BACK TO PORT SHEPSTONE. STOPPING POINTS: PICK UP AND DROP OF PASSENGERS FROM THE FOLLOWING AREAS:- GAMALAKHE TOWNSHIP, INKULU, QINABOUT, ESIGEDLENI, KWAXABA, EMQOLOMBENI, MARBURG, PORT SHEPSTONE TOWN, ZEBRA / MBANGO VALLEY, OGWINI REGIONAL OFFICE, NASH SERVICE STATION, PORT SHEPSTONE / ESAVIDI TECHNICAL COLLEGE, PORT SHEPSTONE HOSPITAL, PICK 'N PAY, PORT SHEPSTONE POST OFFICE, O.K. FURNITURE, SHOPRITE CHECKERS, OLD MAC DONALD, DAWN VIEW, BEACH TERMINUS MYOLA, SURF BAY, ST MICHAEL'S SHELLY BEACH, ESKOM, IVUNGU, IKOMITI EZINYONINI, MANABA FEDERATED TIMBERS, BP GARAGE, ENGINE GARAGE, SPAR SUPERMARKET, MANABA, ENKONGWENI, MARGATE TOWN, CHECKERS, SHOPRITE CHECKERS, CHECKERS, MARGATE POLICE STATION, PICK 'N PAY, VILLAGE OF HAPPINESS, MARGATE SPORTS SCHOOL, MARGATE PROVINCIAL HOSPITAL, MARGATE PRE-PRIMARY, MARGATE PRIMARY, MARGATE PRIMARY, MARGATE AIRPORT, SOUTH COAST ACADEMY, KWAGXAGXA, EZINSIMBINI/ LUSTRE PLATING, KWAMALANDELA, MARGATE EXTENSION 38.7.

2206EX22067A00056413 - GAMALAKHE TO PORT SHEPSTONE VIA IZOTSHA

12.6 2206EX22067A00056413 - GAMALAKHE TO PORT SHEPSTONE VIA IZOTSHA

FROM GAMALAKHE TOWNSHIP PROCEED TO LAMALIA, TURN LEFT ONTO IZOTSHA/ BUSHVALE ROAD, PROCEED TO MARBURG, TURN LEFT ONTO FROM GAMALAKHE TOWNSHIP PROCEED TO LAMALIA, TURN LEFT ONTO IZOTSHAV BUSHVALE ROAD, PROCEED TO MARBURG, TURN LEFT ONTO HARDING ROAD/ N2 AND BACK, TURN LEFT ONTO UMZIMKHULU SUGAR MILL ROAD, TURN RIGHT ONTO ALBERSVILLE ROAD, TURN RIGHT ONTO MBANGO VALLEY ROAD AND BACK, TURN RIGHT ONTO ALBERSVILLE ROAD, PROCEED ONTO REYNOLD STREET, TURN RIGHT ONTO DENNIS PORT SHEPSTONE STREET, PROCEED TO MARINE DRIVE AND BACK, TURN RIGHT ONTO REYNOLD STREET, TURN LEFT ONTO BAZLEY STREET, TURN LEFT ONTO ROAZLEY S FURNITURE, SHOPRITE CHECKERS AND BACK TO GAMALAKHE TOWNSHIP.



LGKZNG08-2022-MAY

REGION: ALL

Application Number: APP0140592

Applicant: BLOSE NQ 3)

ID NO. 6407100675082

Association: QADI-NYUSWA TAXI OWNERS ASSOCIATION

Existing Licence Holder: NOT APPLICABLE **ID NO.** NOT APPLICABLE 5)

7)

Vehicle Type: MINIBUS 9)

Type of application: NEW OPERATING LICENCE

Region: DURBAN WEST 11)

2) Gazette Number: LGKZNG08-2022-MAY

4) **Applicant Address:**

PO BOX397 BOTHA HILL

Existing Licence Holder Address: 6)

NOT APPLICABLE

Operating Licence Number: LGKZN1503000830 8)

1 X 15 (SEATED) + 0 (STANDING) 10)

21004R21004R00047933 - NYUSWA TO PINETOWN
FROM QADI/NYUSWA RANK ALONG UNNAMED ROADS THROUGH SHELELE, MGOGOZI, MABEDLANA, MLAMBO, MKHIZWANE, EZITHOLENI,
MATHEBETHU, MNAMATHA, SHAYAMOYA, SIKHELEKEHLENI, INTO OLD MAIN ROAD PASS VALLEY TRUST, QADI EXTENSION, BOTHA'S HILL, BOTHA'S
HILL STATION, PASS KEARSNEY COLLEGE, INTO MKHIZE ROAD, ASSAGAY ROAD, ALONG THE M3 TO HILLCREST TAXI RANK IN INANDA ROAD, RETURN
TO THE M13, PASS POLICE STATION, HILLDENE, WISTON PARK, GILLETS, MAYTIME CENTRE, KLOOF SHOPPING CENTRE, PROCEED ALONG THE M3 THROUGH FIELD'S HILL TO THE INTERSECTION WITH OLD MAIN ROAD AND RICHMOND ROAD.

ALTERNATE:
TURN LEFT INTO OLD MAIN ROAD IN PINETOWN AND PROCEED TO ANDERSON STREET TAXI RANK AND RETURN TO THE STARTING POINT ALONG THE
SAME ROUTE IN THE OPPOSITE DIRECTION.

TURN RIGHT INTO RICHMOND ROAD, LEFT INTO TRAFFORD ROAD, HILLCLIMB ROAD, SUZUKA ROAD, KYALAMI ROAD, CIRCUIT ROAD, MALCOLM ROAD, CLARK ROAD, MOSS ROAD, ALEXANDER ROAD, BACK IN TO RICHMOND ROAD, INTO OLD MAIN ROAD, LEFT INTO ANDERSON STREET INTO ANDERSON TAXI RANK AND RETURN TO THE STARTING POINT ALONG THE SAME ROUTE IN THE OPPOSITE DIRECTION.



LGKZNG08-2022-MAY

REGION: ALL

Application Number: APP0140599

3) Applicant: R GOVENDER ID NO. 6509045233081 Association: NOT AVAILABLE

Gazette Number: LGKZNG08-2022-MAY 2)

Applicant Address: 4) 25 BETHOLWEST PLACE NEWCENTRE **NEWLANDS WEST** 4037

Existing Licence Holder Address: 6)

NOT APPLICABLE

Existing Licence Holder: NOT APPLICABLE 5)

ID NO. NOT APPLICABLE

Type of application: NEW OPERATING LICENCE 7)

Vehicle Type: BUS 9)

Operating Licence Number: LGKZN1301000285 8)

1 X 65 (SEATED) + 18 (STANDING) 10)

Region: ETHEKWENI AND ILEMBE 11)

12.1 KZPRERC2780811 - VARIOUS BUS ROUTES NEWLANDS WEST DRIVE TO LORNE STREET BUS RANK

INWARDS JOURNEY

INWARDS JOURNEY
FROM THE OUTER TERMINAL POINT AT THE INTERSECTION OF NEWCENTRE DRIVE AND NEWLANDS WEST DRIVE, THEN VIA NEWCENTRE DRIVE,
NEWLANDS WEST DRIVE, CASTLE HILL DRIVE, HILLDALE DRIVE, BRIARDALE DRIVE TO THE INTERSECTION OF CHARDALE CRESCENT AND RETURN
ALONG BRIARDALE DRIVE, INANDA ROAD, SEA COW LAKE ROAD, NORTH COAST ROAD, CONNAUGHT INTERCHANGE, UMGENI ROAD, BEATRICE
STREET, CROSS STREET, CARLISLE STREET, CENTENARY ROAD, LORNE STREET BUS RANK. ALTERNATIVELY

ALIENVALVELT.

1. CENTENARY ROAD, MARKET ROAD, VICTORIA BUS RANK.

2. BEATRICE STREET, GREY STREET, ALICE STREET, SOLDIES WAY, SOLDIERS WAY BUS RANK.

OUTWARD JOURNEY

GOVINAD SOME THEET BUS RANK, CARLISLE STREET, GREY STREET, BEATRICE STREET, ALBERT STREET, UMGENI ROAD. ALTERNATIVELY:

FROM VICTORIA BUS RANK, WARWICK AVENUE, CENTENARY ROAD, CARLISLE STREET, GREY STREET. BEATRICE STREET. ALBERT STREET. UMGENI ROAD.

2. FROM SOLDIERS WAY BUS RANK, FIELD STREET, ALBERT STREET, UMGENI STREET, CONNAUGHT INTERCHANGE, NORTH COAST ROAD, SEA COW

LAKE, BRIARDALE DRIVE TO THE INTERSECTION OF CHARLDALE CRESCENT AND RETURN ALONG BRIARDALE DRIVE, HILLDALE DRIVE, CASTLE HILL, NEWLANDS WEST DRIVE, NEWCENTRE DRIVE TO OUTER TERMINAL.

ROUTE 2

ROUTE 2
INWARD JOURNEY
FROM THE OUTER TERMINAL POINT AT THE INTERSECTION OF RIVERDENE DRIVE AND NEWLANDS WEST DRIVE, THEN VIA RIVERDENE DRIVE,
NEWLANDS WEST DRIVE, EARLSFIELD DRIVE, NEWLANDS WEST DRIVE, HILLGROVE DRIVE, NEWLANDS WEST DRIVE, INANDA ROAD, SEA COW LAKE, NORTH COAST ROAD, CONNAUGHT INTERCHANGE, UMGENI ROAD, BEATRICE STREET, CROSS STREET, CARLISLE STREET, CENTENARY ROAD, LORNE STREET BUS RANK. ALTERNATIVELY:

CENTENARY ROAD, MARKET ROAD, VICTORIA BUS RANK.
 BEATRICE STREET, GREY STREET, ALICE STREET, SOLDIERS WAY, SOLDIERS WAY BUS RANK.
 OUTWARD JOURNEY

FROM LORNE STREET BUS RANK, CARLISLE STREET, GREY STREET, BEATRICE STREET, ALBERT STREET, UMGENI. ALTERNATIVELY:

1. FROM VICTORIA BUS RANK, WARWICK AVENUE, CENTENARY ROAD, CARLISLE STREET, GREY STREET, BEATRICE STREET, ALBERT STREET,

UMGENI ROAD 2. FROM SOLDIERS WAY BUS RANK, FIELD STREET, ALBERT STREET, UMGENI ROAD, THEN VIA UMGENI ROAD, CONNAUGHT INTERCHANGE, NORTH COAST ROAD, SEA COW LAKE ROAD, INANDA ROAD, NEWLANDS WEST DRIVE, HILLGROVE DRIVE, NEWLANDS WEST DRIVE, EARLSFIELD DRIVE,

NEWLANDS WEST DRIVE, RIVERDENE DRIVE TO OUTER TERMINAL.

ROUTE 3 INWARD JOURNEY

FROM THE OUTER TERMINAL POINT IN MILARINA DRIVE, THEN VIA MILARINA DRIVE, INANDA ROAD, SEA COW LAKE ROAD, NORTH COAST ROAD, CONNAUGHT INTERCHANGE UMGENI ROAD, BEATRICE STREET, CROSS STREET, CARLISLE STREET, CENTENARY ROAD, LORNE STREET BUS RANK. ALTERNATIVELY:

 CENTENARY ROAD, MARKET ROAD, VICTORIA BUS RANK 2. BEATRICE STREET, GREY STREET, ALICE STREET, SOLDIERS WAY INTO SOLDIERS WAY BUS RANK. OUTWARD JOURNEY

FROM LORNE STREET BUS ROAD. CARLISLE STREET. GREY STREET. BEATRICE STREET. ALBERT STREET. UMGENI ROAD.

ALTERNATIVELY:

1. FROM VICTORIA BUS RANK, WARWICK AVENUE, CENTENARY ROAD, CARLISLE STREET, BEATRICE STREET, ALBERT STREET, UMGENI ROAD.

2. FROM SOLDIERS WAY BUS RANK, FIELD STREET, ALBERT STREET, UMGENI STREET, UMGENI ROAD, CONNAUGHT INTERCHANGE, NORTH COAST ROAD, SEA COW LAKE, INANDA ROAD, MILARINA DRIVE TO THE OUTER TERMINAL. ANNEXURE B

CHARTER SERVICES

PERSONS WHO HAVE ORGANISED THEMSELVES INTO A GROUP AND THEIR PERSONAL EFFECTS:
DEPARTING WITHIN THE RADIUS OF 10 (TEN) KILOMETERS FROM THE FOSA SETTLEMENT IN NEWLANDS WEST TO POINTS WITHIN THE PROVINCE OF KWA ZULU NATAL AND RETURN.

SUBJECT TO THE EXPLICIT CONDITION THAT THE CONVEYANCE OF SUCH A GROUP OF PERSONS MAY ONLY BE UNDERTAKEN IF THE SAME GROUP OF PERSONS UNDERTAKE THE FORWARD JOURNEY AND THE RETURN JOURNEY AS A PARTY FOR THE EXCLUSIVE MUTUAL PURPOSE TO ATTEND ONE OR MORE OF THE FOLLOWING OCCASIONS:

A WEDDING

(II) A FUNERAL

(IIÍ) A RELIGIOUS GATHERING

(IV) A SPORTS MEETING, EITHER AS COMPETITORS OR AS SPECTATORS (V) A PICNIC OR ANY OTHER SIMILAR FORM OF ORGANISED AMUSEMENTS OR RECREATION.



LGKZNG08-2022-MAY

REGION: ALL

1) Application Number: APP0140605

3) Applicant: □ T M BUS SERVICES ID NO. 2005/067817/23 Association: NOT AVAILABLE

5) Existing Licence Holder: T MOLOI

ID NO. 6310175525085

7) Type of application: NORMAL TRANSFER

9) Vehicle Type: OTHER

11) Region: AMAJUBA

2) Gazette Number: LGKZNG08-2022-MAY

4) Applicant Address: P.O BOX 60668 INGQAYIZIVELE

6) Existing Licence Holder Address: P.O BOX 60668

INGQYIZIVELE 2957

8) Operating Licence Number: LGKZN0305000219

10) 1 X 65 (SEATED) + 18 (STANDING)

12.1 KZPRERC2745237 - CHARTER SERVICE AND THEIR PERSONAL EFFECTS
FROM POINT WITHIN THE ARRANGED PICK UP POINT SCHOOLS ON CULTURAL AND EDUCATIONAL TOURS TO POINTS WITHIN THE KZN,MPUMALANGA,FREE STATE AND GAUTENG CHURCHES WEDDING AND FUNERALS

12.2 KZPRERC2745286 - FROM OLD MADADENI KZT DEPOT TO NEWCASTLE
FROM MD16 TO PICK UP POINTS AT THE FOLLOWING SECTIONS MD83,MD5 TO MD7 TO MD8 TO MR15 TO MAD10 TO MM45 TO MM34,TO MAD9, TO MD8
TO MF42,TO MF23 TO MF17 TO MF1 TO MAD7 MF42,ME14 TO MAD3 TO MAD1,PROCEED PASS MADADENI COLLEGE AND MADADENI POLICE STATION TO
IKWEZI TO PA83 JOIN N11 TO NEWCASTLE TURN LEFT TO ALLEN STREET TO DROP OFF AT NEWCASTLE SENIOR PRIMARY SCHOOL PROCEED TO
BUSY BEE PRIMARY TURN LEFT TO HARDING STREET TURN RIGHT TO SUTHERLAND STREET,TURN LEFT TO KIRKLAND STREET TURN RIGHT TO BIRD
STREET OFF LOAD AT S.E VAWDA PRIMARY TURN LEFT TO CLYMPIC STREET TURN RIGHT TO NEWKYN STREET TURN RIGHT TO KIRKLAND STREET
TURN RIGHT TO CENTRE STREET TO OFFLOAD AT SURYAVILLE PRIMARY TURN LEFT TO LENNOXTON STREET OFF LOAD AT LENNOXTON PRIMARY
SCHOOL AND RETURN THE SAME ROUTE IN THE AFTERNOON.



LGKZNG08-2022-MAY

REGION: ALL

Application Number: APP0140608

Applicant: ☐ TM BUS SERVICES ID NO. 2005/067817/23 Association: NOT AVAILABLE

Existing Licence Holder: T MOLOI 5)

3)

Type of application: NORMAL TRANSFER

Vehicle Type: OTHER

ID NO. 6310175525085

Region: AMAJUBA 11)

2) Gazette Number: LGKZNG08-2022-MAY

4) **Applicant Address:** INGQAYIZIVELE

Existing Licence Holder Address: P.O BOX 60668 6) **INGQYIZIVELE**

Operating Licence Number: LGKZN0305000218 8)

1 X 64 (SEATED) + 19 (STANDING) 10)

KZPRERC2744992 - CHARTER SERVICE AND THEIR PERSONAL EFFECTIVE FROM POINT WITHIN THE ARRANGED PICK UP POINT SCHOOLS ON CULTURAL AND EDUCATIONAL TOURS TO POINTS WITHIN THE KZN,MPUMALANGA,FREE STATE AND GAUTENG CHURCHES WEDDING AND FUNERALS 12.1

12.2 KZPRERC2745041 - DEPART FROM OLD MADADENI KZT BEHIND SHOPRITE AT THE GATE TURN LEFT MASHOBANE STREET PASS AMAJUBA STREET ON KZPRERCZ/45041 - DEPART FROM OLD MADADENI KZT BEHIND SHOPTIE AT THE GATE TURN LEFT TO MASHOBANE STREET PASS AMAJUBA STREET ON THIRD TURN OFF TURN RIGHT TO PICK UP POINTS AND TURN LEFT TO MEATH STREET, TURN RIGHT MOT TURN RIGHT TO ME35 AND LEFT TO ME31 LEFT TO ALBERT LUTHULI RIGHT NELSON MANDELA PROCEED STRAIGHT PASS MADADENI POLICE STATION TO T-JUNCTION ROBOTS TURN RIGHT TO P483 PROCEED TO JOIN N11 TO NEWCASTLE TURN RIGHT TO ALLEN STREET TO NEWCASTLE JUNIOR PRIMARY OFFLOAD PASS TO BUSY BEE PRIMARY, TURN LEFT TO HARDING STREET TURN RIGHT TO SUTHERLAND STREET, LEFT TO KIRKLAND STREET TURN RIGHT TO BIRDS STREET OFFLOAD AT S.E VAWDER PRIMARY TURN LEFT TO OLYMPIC STREET TURN RIGHT TO NEWKYN STREET TURN RIGHT TO KIRKLAND STREET RIGHT TO CENTRE STREET OFFLOAD AT SURYAVILLE PRIMARY SCHOOL TURN LEFT TO LENNOXTON STREET OFFLOAD AT LENNOXTON PRIMARY. IN THE AFTERNOON RETURN THE SAME ROUTE IN REVERSE



LGKZNG08-2022-MAY

REGION: ALL

Application Number: APP0140611

Applicant: ☐ T M BUS SERVICES 3) ID NO. 2005/067817/23 Association: NOT AVAILABLE

Existing Licence Holder: T MOLOI 5)

ID NO. 6310175525085

Type of application: NORMAL TRANSFER

Vehicle Type: OTHER

Region: AMAJUBA 11)

12.2

2) Gazette Number: LGKZNG08-2022-MAY

4) **Applicant Address:** P.O BOX 60668 INGQAYIZIVELE

Existing Licence Holder Address: P.O BOX 60668 6)

INGQYIZIVELE

8) Operating Licence Number: LGKZN0305000216

1 X 62 (SEATED) + 8 (STANDING) 10)

12.1 KZPRERC2745188 - MADADENI OLD DEPORT KZT

> STARTING POINT MD16 TO PICK UP SCHOLARS AT MD33 TO MD5 TO MD7 TO MD8 TO MD15 TO MAD10 TO MM45 TO MM34 TO MAD9 TO MD8 TO MF42 TO MF23 TO MF17 TO MF1 TO MAD7 TO MF42 TO MF41 TO MAD3 TO MAD1 PASS MADADENI COLLEGE AND MADADENI POLICE STATION VIA IKWEZI TO INGAGANE BRIDGE TO JOIN N11 TO NEWCASTLE TURN LEFT TO ALLEN STREET TO NEWCASTLE SENIOR PRIMARY AND DROP SCHOLARS PROCEED TO BUSY BEE PRIMARY TURN LEFT TO HARDING STREET TO SUTHERLAND STREET TO KIRKLAND STREET TURN RIGHT TO BIRDS STREET OFFLOAD AT SE VAWDA PRIMARY TURN RIGHT TO OLYMPIC STREET TURN RIGHT TO TO DOMANIC STREET TURN LEFT TO TAQORE STREET TURN LEFT TO JENKY STREET TURN LEFT TO KIRKLAND STREET TURN RIGHT TO CENTRE STREET AND OFFLOAD AT SURYAVILLE PRIMARY TURN LEFT TO LENNOXTON.

USE THE SAME ROUTE BACK TO MADADENI IN THE AFTERNOON.

KZPRERC2745237 - CHARTER SERVICE AND THEIR PERSONAL EFFECTS FROM POINT WITHIN THE ARRANGED PICK UP POINT SCHOOLS ON CULTURAL AND EDUCATIONAL TOURS TO POINTS WITHIN THE KZN,MPUMALANGA,FREE STATE AND GAUTENG CHURCHES WEDDING AND FUNERALS



LGKZNG08-2022-MAY

REGION: ALL

Application Number: APP0140613

3) Applicant: ZB SHANGE ID NO. 8604115514086

Association: MANDINI-SUNDUMBILI AND TUGELA TAXI O.A

Existing Licence Holder: MD SHANGE 5)

ID NO. 5802055545085

Gazette Number: LGKZNG08-2022-MAY 2)

Applicant Address: 4) .O. BOX 4165 SUNDUMBILI 4491

Existing Licence Holder Address: 6)

P.O. BOX 4165 SUNDUMBILL KWA ZULU NATAL

Operating Licence Number: LGKZN0903000459 8)

1 X 12 (SEATED) + 0 (STANDING) 10)

Type of application: DECEASED TRANSFER 7)

Vehicle Type: MINIBUS 9)

11) Region: ILEMBE

12.1 2206WA2206W900047517 - MANDINI TAXI RANK TO NONGOMA

> FROM MANDINI TAXI RANK USE THE OUTWARDS ROUTES AS STATED IN ROUTE2 ABOVE THEN ALONG R66 BECOMING KING DINIZULU HIGHWAY IN ULUNDI WHICH CHANGES BACK TO R66 AFTER PASSING ULUNDI, THEN IN NONGOMA STILL ALONG THE SAME ROUTE TURN LEFT INTO NONGOMA TAXI RANK.

REVERSE ROUTE.

FROM NONGOMA TAXI RANK TURN RIGHT INTO R66 THEN PROCEED STRAIGHT TO THE STARTING POINT USING THE SAME FORWARD ROUTE

12.2 2206WA2202H110047518 - MANDINI TO EMPANGENI

> FROM MANDINI TAXI RANK EITHER DRIVE ALONG ROAD NO.P459 THEN JOIN ROAD NO.258 TOWARDS R102 NORTHWARDS OR DRIVE ALONG ROAD NO.P459 BECOMING WHITE STREET AT ISITHEBE AND PROCEED ALONG AS DETAILED ABOVE IN ROUTE2 TOWARDS R102,AT EMPANGENI R102 BECOMES GRANTHAM HIGHWAY THEN TURN RIGHT TOWARDS FOURTH AVENUE CIRCLE THEN LEFT AND DRIVE ALONG TANNER ROAD THEN RIGHT INTO A DRIVE-WAY WHICH LEADS TO EMPANGENI TAXI RANK A AND FINALLY LEFT INTO A LONG DISTANCE TAXI RANK.

REVERSE ROUTE.

FROM EMPANGENI TAXI RANK JOIN TANNER ROAD THEN TURN LEFT AND DRIVE INTO FOURTH AVENUE CIRCLE AND PROCEED ALONG 1802, USE THE SAME FORWARD ROUTE TO DRIVE BACK TO THE STARTING POINT

12.3 2206WA1205GJ10047523 - MANDINI TO STANGER

FROM MANDINI TAXI RANK MAKE USE OF OUTWARD ROUTES AS DETAILED IN ROUTE1 ABOVE THEN AT AN INTERSECTION OF RI02 AND BLYTHEDALE BEACH IN STANGER TURN RIGHT INTO LINK STREET AND RIGHT AGAIN JOINING BALCOMB STREET THEN LEFT INTO STANGER TAXI RANK. RETURN USING THE SAME ROUTE

12.4

2206WA2206LS10047529 - MANDINI TAXI RANK TO DURBAN TAXI RANK
FROM MANDINI TAXI RANK PROCEED ALONG AN OUTWARD ROAD FROM THE RANK THEN TURN RIGHT INTO ROAD NO.P459, DRIVE ALONG THEN
TURN LEFT INTO ROAD NO.258 THEN PROCEED ONTO AN ON RAMP TO R102, TURN LEFT SOUTHWARDS ALONG R102.AT STANGER TURN LEFT INTO
BLYTHEDALE BEACH DRIVE ALONG R74 AND THEN JOIN INTO N2 FREEWAY. PROCEED ALONG N2 FREEWAY AND TURN LEFT AT UMHLANGA INTO M41
LEFT INTO M4, THEN PROCEED TOWARDS THE CITY CENTRE ALONG M4 AND TURN RIGHT INTO M7W ARGYLE ROAD THEN LEFT INTO R102 UMGENI
ROAD. PROCEED ALONG AND TURN RIGHT INTO LEOPOLD STREET THEN LEFT MARKET ROAD AND THEN JOIN WILLIAMS ROAD. TURN RIGHT INTO SMITH STREET THEN RIGHT INTO WARWICK AVENUE. RIGHT INTO ALICE STREET AND THEN LEFT INTO ALBERT STREET AND PARK ON THE RIGHT INTO THE TEACHER'S CENTRE TAXI RANK.

ACTERNATIVE ROUTE
FROM MANDINI TAXI RANK PROCEED AS STATED ABOVE IN ROUTE1.ALONG ROAD NO.258 TURN RIGHT INTO N2 FREEWAY DRIVE ALONG AND AT E.B.
CLOETE JUNCTION TURN LEFT INTO N3 TOWARDS EAST THEN JOIN OLD DUTCH ROAD BECOMING ALICE STREET THEN RIGHT INTO MARKET ROAD
PROCEED ALONG AND DROP OFF PASSENGERS AT BEREA STATION THEN PROCEED ALONG WILLIAMS ROAD AND TURN RIGHT INTO SMIT STREET
AND PROCEED AS STATED ABOVE TO THE FINAL DESTINATION.

FROM TEACHER'S CENTRE TAXI RANK EITHER RIGHT INTO UMGENI ROAD TURN RIGHT INTO LEOPOLD STREET AND JOIN CANONGATE ROAD THEN PROCEED STRAIGHT INTO N3 FREEWAY AND DRIVE BACKWARDS USING THE SAME FORWARD ROUTE AS STATED ABOVE OR DRIVE ALONG UMGENI ROAD THEN PROCEED AS STATED IN THE FORWARD ROUTE ABOVE.

12.5 2206WA2100DX10047487 - MANDINI TAXI RANK TO MELMOTH TAXI RANK

FROM MANDINI TAXI RANK USE THE OUTWARD ROUTES AS STATED IN ROUTE2 ABOVE THEN ALONG R66/ R34 MELMOTH BECOMING PIET RETIEF STREET TURN RIGHT INTO VICTORIA STREET AND THEN TURN LEFT INTO MELMOTH TAXI RANK

FROM MELMOTH TAXI RANK TURN RIGHT INTO VICTORIA STREET AND LEFT INTO PIET RETIEF STREET BECOMING R66 PROCEED ALONG BACKWARDS TO THE STARTING POINT USING THE SAME FORWARD ROUTE.

2206WA22076I10047489 - MANDINI TAXI RANK TO ULUNDI TAXI RANK 12.6

FROM MANDINI TAXI RANK USE THE OUTWARD ROUTES AS STATED IN ROUTE2 ABOVE THEN ALONG R66/ R34 BECOMING R66 WHICH CHANGES INTO KING DINIZULU HIGHWAY IN ULUNDI TURN RIGHT INTO PRINCESS MAGOGO STREET THEN LEFT INTO ULUNDI TAXI RANK.

REVERSE ROUTE

FROM ULUNDI TAXI RANK TURN RIGHT INTO PRINCESS MAGOGO STREET THEN LEFT INTO KING DINIZULU HIGHWAY BECOMING R66 THEN DRIVE BACKWARDS ALONG THE SAME FORWARD ROUTE.



LGKZNG08-2022-MAY

REGION: ALL

12.7 2206WA22071T10047514 - MANDINI TO ESHOWE

FROM MANDINI TAXI RANK TURN LEFT INTO ROAD NO.P459 BECOMING WHITE STREET AT ISITHEBE WHICH ALSO CHANGES INTO ROAD NO.P265, PROCEED ALONG AND TURN LEFT AND JOIN R102.TURN LEFT AND PROCEED ALONG R66, TURN LEFT INTO ROAD NO.P323 BECOMING JOHN ROSS HIGHWAY THEN RIGHT INTO OSBORNE ROAD AND INTO A ROAD WHICH LEADS TO ESHOWE TAXI RANK.

FROM MANDINI TAXI RANK TURN RIGHT INTO ROAD NO.459 TURN LEFT INTO ROAD NO. 258 PROCEED STRAIGHT AND TURN LEFT INTO R102 THEN DRIVE ALONG AS STATED ABOVE TO THE FINAL DESTINATION.

DRIVE ALONG ROAD NO 258 AND TURN LEFT INTO N2 FREE WAY THEN LEFT INTO R66 ESHOWE DIRECTION AND PROCEED ALONG R66 THEN LEFT TURN INTO KANGELA ROAD AND LEFT TURN IN TO MANGOSUTHU BUTHELEZI DRIVE AND LEFT INTO OSBORNE ROAD THEN RIGHT INTO A ROAD WHICH LEADS TO ESHOWE TAXI RANK.

REVERSE ROUTE:

FROM ESHOWE TAXI RANK TURN LEFT INTO MAIN ROAD THEN RIGHT INTO JOHN ROSS HIGHWAY BECOMING ROAD NO.823 AND THEN DRIVE BACKWARDS USING THE SAME FORWARD ROUTE OR FROM JOHN ROSS HIGHWAY PROCEED INTO OSBORNE ROAD, THEN RIGHT INTO MANGOSUTHU BUTHELEZI DRIVE AND RIGHT INTO KANGELA ROAD THEN RIGHT INTO F66 AND DRIVE BACKWARDS USING THE SAME FORWARD

12.8

2206WA2206W900047516 - MANDINI TAXI RANK TO MTUBATUBA TAXI RANK FROM MANDINI TAXI RANK USE THE OUTWARD ROUTES MENTIONED IN ROUTE 2 ABOVE THEN ALONG ROAD NO. 258 TURN LEFT AND PROCEED ALONG N2 FREE WAY. DRIVE ALONG № AND AFTER PASSING KWAMSANE TOWNSHIP TURN RIGHT INTO ROAD NO. 12937/ R618 PROCEED ALONG THEN TURN LEFT INTO RIVERVIEW ROAD AND THEN RIGHT INTO INYATHI ROAD RIGHT AGAIN INTO INKOSI MTUBATUBA ROAD THEN PROCEED STRAIGHT TO THE TAXI RANK.

FROM MTUBATUBA TAXI RANK DRIVE ALONG INKOSI MTUBATUBA ROAD THE TURN LEFT INTO INYATHI ROAD AND THEN DRIVE BACKWARDS USING THE SAME FORWARD ROUTE.

2206WA22074410047527 - MANDINI TAXI RANK TO MKUZE TAXI RANK

2200WA22074410U47327 - WANDENDRI LAAT RAWN TO WINDZE TAATRAWN FROM MANDINI TAXI RANK MAKE USE OF OUTWARDS ROUTES AS DETAILED IN ROUTES8 & 9 ABOVE, THEN ALONG R102 PROCEED ALONG AS STATED IN ROUTE 14 ABOVE AND ARRIVE AT MKUZE TAXI RANK.



LGKZNG08-2022-MAY

REGION: ALL

Gazette Number: LGKZNG08-2022-MAY

Existing Licence Holder Address:

Application Number: APP0140622

Applicant: GN NTOMBELA ID NO. 6508020311086

3)

12.6

Association: NQUTHU DISTRICT PIONEERS TAXI ASSOC.

Existing Licence Holder: NOT APPLICABLE 5)

ID NO. NOT APPLICABLE

Type of application: NEW OPERATING LICENCE 7)

Vehicle Type: MINIBUS 91

Operating Licence Number: LGKZN0203000525 8)

Applicant Address:

NOT APPLICABLE

NQUTHU KWAZULU-NATAL

3135

1 X 15 (SEATED) + 0 (STANDING) 10)

Region: UMZINYATHI 11)

2207GY2207GY00050419 - CONDITIONS/RESTRICTIONS

12207GYZZU7GYZUUUUUUTI CONDITIONS/RESTRICTIONS

1. PASSENGERS MAY BE PICKED UP AND / OR SET DOWN ONLY DESIGNATED TAXI RANKS OR TAXI STOPS, WHICH SHALL EXCLUDE BUS STOPS.

2. ON THE INBOUND TRIP TO DURBAN, PIETERMARITZBURG, EMPANGENI, NEWCASTLE, VRYHEID, DUNDEE, LADYSMITH, AND JOHANNESBURG NO PASSENGERS MAY BE PICKED UP ON ROUTE FROM LEAVING THE MAGISTERIAL OF NQUTHU UNTIL REACHING THE DESTINATION RANK.

3. ON THE RETURN TRIP TO NQUTHU, NO PASSENGERS MAY BE SET DOWN UNTIL REACHING THE MAGISTERIAL DISTRICT OF NQUTHU.

4. ENTRY OR RANKING ON PRIVATE PROPERTY IS NOT PERMITTED WITHOUT THE WRITTENPERMISSION OF THE LANDLORD, A COPY OF WHICH MUST BE SUPPLIED TO THE BOARD BEFORE UPLIFTING THE OPERATING LICENCE

2)

4)

6)

5. WITHOUT HAVING ENTERED INTO AN AGREEMENT WITH THE O'THER OPERATORS ON A COMMON ROUTE, AS CONTEMPLATED BY SECTIONS (2) (B)
OF ACT 22 OF 2000, PICKING UP OR SETTING DOWN OF PASSENGERS ON SUCH ROUTE IS NOT PERMITTED. A COPY OF SUCH AGREEMENT MUST BE SUPPLIED TO THE BOARD.

6. AT RANKS, WHETHER ON-STREET OR OFF-STREET, ONLY THE TAXIS THAT CAN BE ACCOMMODATED IN THE DEMARCATED AREA MAY OCCUPY TH RANK, EXCESS VEHICLES MUST HOLD ELSEWHERE AT DESIGNATED HOLDING ARREARS. 7. RANK PERMITS OR LETTERS OF AUTHORITY MUST BE PRODUCED WHEN UPLIFTING, IN RESPECT OF ALL RANKS IN MUNICIPAL ARREARS, IN PARTICULAR MAJOR TOWNS AND CITIES AND IN PARTICULAR IN RESPECT OF INTER-PROVINCIAL DESTINATIONS.

PARTICULAR MAJOR TOWNS AND CITIES AND IN PARTICULAR IN RESPECT OF INTER-PROVINCIAL DESTINATIONS.

8. THE VEHICLE MUST BE COVERED BY MOTOR VEHICLE INSURANCE AS WELL AS PERSONAL LIABILITY INSURANCE.

9. THE ALLOCATION OF ANY ROUTE OR PORTION OF HE ROUTE IS SUBJECT TO THE CONDITION THAT HAS BEEN APPROVED AND ALLOCATED IN
GOOD FAITH AND SUCH ROUTE WILL BE INVALID SHOULD IT TRANSPIRE THAT THE ROUTE OR PORTION THEREOF WILL, OR HAS CAUSED CONFLICT
DUE TO IT HAVING BEEN APPROVED BASED ON INCORRECT OR FALSE INFORMATION SUPPLIED TO THE BOARD, OR AS A RESULT OF AN ERROR. IN
SUCH INSTANCE THE OPERATING LICENCE MUST BE RETURNED TO THE BOARD FOR CORRECTION.

2207GY2207GY00050412 - GRACE SUB TO NZIMANDE FROM GRACE SUB RANK, INTO AND ALONG P54, INTO R34, RIGHT INTO P251 AND PROCEED TO NZIMANDE MINE AND RETURN. 12.2

2207GY2207GY00050413 - GRACE SUB TO NZIMANDE FROM GRACE SUB RANK, INTO AND ALONG P54, INTO R34, RIGHT INTO P251 AND PROCEED TO NZIMANDE MINE AND RETURN. 12.3

12.4 2207GY2206KU10047656 - NQUTU TO DURBAN

2201G 12200G 10047030 - 10047030 STATION AND PROCEED ALONG UMNOENI ROAD INTO SOLDIERS WAY, RIGHT INTO LEOPOLD STREET, LEFT INTO MARKET STREET, RIGHT INTO SMITH STREET, RIGHT INTO WARWICK AVENUE, INTO UNIVERSITY AVENUE TAXI RANK AND RETURN ALONG WARWICK AVENUE, RIGHT INTO ALICE STREET, LEFT INTO ALBERT STREET, RIGHT INTO UMNGENI ROAD AND RETURN TO NQUTHU ALONG THE FORWARD ROUTE IN REVERSE.

2207GY2202BQ10047668 - NQUTU TO NEWCASTLE
FROM NQUTHU TAXI RANK INTO AND ALONG INTO AND ALONG IS 4 TO BLOOD RIVER, INTO R34(P41), INTO R37, LEFT INTO N11 AND PROCEED TO
NEWCASTLE, INTO ALLEN STREET AT THE LAST ROBOT TURN LEFT AND RIGHT TO NEWCASTLE TAXI RANK RETURN TO NQUTHU ALONG THE 12.5

FORWARD ROUTE IN REVERSE

2207GY2207J510047669 - NOUTHU TO EMONDLO

FROM NOUTHU TO EMONDLO TAXI RANK ALONG P54, TURN OFF AT MASONDO CROSSING WHICH BECOMES R9 PICKING UP AND DROPPING OFF EN ROUTE AND RETURN ALONG THE FORWARD ROUTE IN REVERSE.

12.7 2207GY2207.I510047671 - NOUTHU TO VRYHEID

> FROM NQUTHU INTO AND ALONG P54, TURN OFF AT MASONDO CROSSING WHICH BECOMES P9, PROCEED ALONG MONDLO/GOBINSIMBI WHICH BECOMES R14 AND PROCEED TO JUNCTION OF VRYHEID AND MELMOTH ROADS WHICH BECOMES R43 AND PROCEED TO UTRECHT STREET IN VRYHEID.AT THE FIRST ROBOT, TURN RIGHT AND SHORT LEFT VRYHEID TAXI RANK AND RETURN ALONG THE FORWARD ROUTE IN REVERSE.

12.8 2207GY2207EP10047677 - NQUTHU TO NKANDLA

> FROM NQUTHU TAXI RANK INTO AND ALONG 168 TO FORT LOUIS,INTO AND ALONG 150-3 STRAIGHT TO NKANDLA TAXI RANK AND RETURN ALONG THE FORWARD ROUTE IN REVERSE

12.9

2207GY1205GJ10047654 - NQUTU TO JOHANNESBURG
FROM NQUTHU TAXI RANK R66 PROCEED TO MNYANDU CROSSING TURN LEFT TO R3/R68 BYPASS DUNDEE ALONG VICTORIA STREET, INTO KAREL LANDMAN, JOINING R68, RIGHT INTO AND LONG M1, BY PASS NEWCASTLE AND PROCEEDING THROUGH VOLKRUST ALONG JOUBERT STREET INTO DAN PIENAAR STREET (R543) INTO AND LONG M1, BY PASS NEWCASTLE AND PROCEEDING THROUGH VOLKRUST ALONG JOUBERT STREET INTO DAN PIENAAR STREET (R543) INTO AND ALONG R23 TO STANDERTON, PASSING THROUGH STANDERTON, ALONG BOTHA STREET, LOMBARD STREET, KROG STREET INTO R23 BY PASSING GREYLINGSTAD AND BALFOUR TOWARDS HEIDELBERG, TURN RIGHT INTO M, PROCEED DIRECT INTO VOSLOORUS TAXI RANK AND PROCEED DIRECT TO M2 INTO AND ALONG M17, PEASE ROAD INTO BARA CITY TAXI RANK AND RETURN INTO NQUTHU ALONG THE FORWARD ROUTE IN REVERSE.

2207GY1205GJ10047655 - NQUTU TO JOHANNESBURG CBD 12.10

FROM NQUTU TAXI RANK INTO R34 TO BLOODRIVER, BYPASSING UTRECHT,RIGHT INTO NI1 AND PROCEED AS IN ROUTE (JOHANNESBURG)

2207GY2207GY00047657 - NQUTU TO EMPANGENI 12.11

FROM NOUTHU TAXI RANK ALONG THE SAME ROUTE AS IN3ABOVE UP TO NKWALINI ALONG R66 AT KWALINI TURN LEFT INTO AND ALONG R84,WHICH BECOMES MAIN ROAD AND PROCEED DIRECT TO EMPANGENI TAXI RANK AND RETURN THE FORWARD ROUTE IN REVERSE

12.12 2207GY2207BP10047658 - NQUTHU TO DUNDEE

FROM NQUTHU TAXI RANK, INTO P36/2 INTO R68, LEFT INTO R33 INTO VICTORIA STREET, RIGHT INTO SMITH STREET INTO DUNDEE TAXI RANK AND RETURN TO NQUTHU ALONG THE FORWARD ROUTE IN REVERSE.

2207GY2207J510047659 - NQUTU TO NONDWENI FROM NQUTHU TAXI RANK TO NONDWENI TAXI RANK ALONG MAIN ROAD (196-2 AND RETURN ALONG THE FORWARD ROUTE IN REVERSE.(PICKING UP AND SETTING DOWN PASSENGERS EN ROUTE.



LGKZNG08-2022-MAY REGION: ALL

12.14	2207J52207J500047660 - NONDWENI TO VRYHEID FROM NONDWENI INTO ALONG P63-2,LEFT INTO R48(P59-4) AND PROCEED TO MONDLO - VRYHEID ROAD CROSSING WHICH IS R17, TURN LEFT INTO R34 AND PROCEED INTO AND ALONG EAST STREET,LEFT INTO CHURCH STREET AND TURN LEFT INTO VRYHEID TAXI RANK AND RETURN ALONG FORWARD ROUTE IN RESERVE.
12.15	2207GY2206YH10047661 - NQUTHU TO ULUNDI
	FROM NQUTHU TAXI RANK TO ULUNDI TAXI RANK PROCEED ALONG F68 TO BABANANGO ALONG F68, TURN LEFT TO GRAVEL ROAD F432 DOWN TO A T-JUNCTION FROM VRYHEID TO MELMOTH (R34) RIGHT INTO AND R34, LEFT INTO AND ALONG F66 INTO ULUNDI TAXI RANK AND RETURN WITH SOME PASSENGERS ALONG THE FORWARD ROUTE IN RESERVE.
12.16	2207GY2202DH10047662 - NQUTHU TO LADYSMITH
	FROM NQUTHU TAXI RANK, INTO AND ALONG P36/1 (R68), LEFT INTO R33 TO DUNDEE, PASSING THROUGH DUNDEE ALONG VICTORIA STREET, INTO KAREL LANDMAN STREET, JOINING R68 AND PROCEED ALONG R68, BYPASSING GLENCOE, LEFT INTO ALONG M11-2 TO LADYSMITH. AT THE FIRST ROBOT, TURN LEFT INTO ILLING ROAD, AND PROCEEDS TO ILLING ROAD TAXI RANK AND RETURN ALONG THE FORWARDS ROUTE IN REVERSE
12.17	2207GY22068T10047663 - NQUTHU TO PIETERMARITZBURG
	FROM NQUTHU TAXI RANK PROCEED AS PER ROUTE31 TO LADYSMITH. UPON ENTERING LAD TO PIETERMARITZBURG VIA DUNDEE VIA WHICH BECOMES R33/R68 VIA GLENCOE R1YSMITH TURN LEFT AT THE FIRST TRAFFIC LIGHT INTO AND ALONG R4 INTO P325 BECOMING P544,INTO R103 BYPASSING COLENSO INTO N3 AND PROCEED DIRECT TO PIETERMARITZBURG. ENTERING PIETERMARITZBURG LEFT INTO THE CHURCH STREET OFF-RAMP, RIGHT INTO CHURCH STREET AND PROCEEDS INTO THE APPROVED TAXI RANK OFF CHURCH STREET AND RETURN ALONG THE FORWARD ROUTE IN REVERSE.
12.18	2207GY2207GY00047664 - NQUTU TO QHUDENI FROM NQUTHU TAXI RANK INTO AND ALONG F68 AND AND TURN RIGHT INTO P16/3 TO P32 KWABALOYI QHUDENI AND RETURN TO NQUTHU WITH ALONG THE FOWARD ROUTE IN REVERSE.
12.19	2207GY2207GY00047665 - SIBONGILE TO NQUTU FROM SIBONGILE ALONG L1993 INTO R68 AND PROCEED INTO NQUTHU TAXI RANK AND RETURN.
12.20	2207GY2207GY00047666 - MABULULWANE TO NQUTU FROM MABULULWANE SUB TAXI RANK INTO AND ALONG DI297 INTO R68 AND PROCEED TO NQUTHU TAXI RANK AND RETURN.
12.21	2207GY2207GY00047672 - ZICOLE TO NQUTU FROM KWAMBATHA TRADING STORE INTO AND ALONG DI347,RIGHT INTO P54 AND PROCEED TO NQUTHU TAXI RANK AND RETURN ALONG THE FORWARD ROUTE IN REVERSE.
12.22	2207GY2207GY00047673 - ST. AUGUSTINE TO NQUTU FROM AUGUSTINE'S SCHOOL INTO AND ALONG D1361,RIGHT INTO R68 AND PROCEED TO NQUTHU TAXI RANK AND RETURN ALONG THE FORWARD ROUTE IN RESERVE.
12.23	2207GY2207GY00047674 - SILUTSHANA TO NQUTU FROM SILUTSHANA SUB RANK INTO AND ALONG F68 TO NQUTHU TAXI RANK AND RETURN ALONG THE FORWARD ROUTE IN RESERVE
12.24	2207GY2207GY00047675 - HLATHI DAM TO NQUTU FROM HLATHI DAM SUB RANK INTO AND ALONG R68 TO NQUTHU TAXI RANK AND RETURN ALONG THE FORWARD ROUTE IN RESERVE.
12.25	2207GY2207GY00047676 - ISANDLWANA TO NQUTHU FROM ISANDLWANA SUB RANK INTO AND ALONG 158, TURN LEFT INTO R68 AND PROCEED TO NQUTHU TAXI RANK AND RETURN ALONG THE FORWARD ROUTE IN REVERSE.
12.26	2207GY2207GY00047678 - NCEPHENI TO NQUTU FROM NCEPHENI SUB TAXI RANK INTO AND ALONG 158, TURN INTO R68 AND PROCEED TO NQUTHU TAXI RANK AND RETURN ALONG THE FORWARD ROUTE IN RESERVE.
12.27	2207GY2207GY00050375 - MABULULWANE TO NQUTU FROM MABULULWANE SUB TAXI RANK INTO AND ALONG DI297 INTO R68 AND PROCEED TO NQUTHU TAXI RANK AND RETURN.
12.28	2207GY2207GY00050409 - HLAZAKAZI TO NQUTHO FROM HLAZAKAZI SUB TAXI RANK INTO AND ALONG D1362, INTO R68 AND PROCEED TO NQUTHU TAXI RANK AND RETURN.
12.29	2207GY2207GY00050410 - MBOKODWENI TO NQUTU FROM MBOKODWE TO NQUTHU INTO AND ALONG L1992, INTO R68 PROCEED TO NQUTHU TAXI RANK AND RETURN.
12.30	2207GY2207GY00050411 - GRACE SUB TO NQUTU FROM GRACE SUB RANK INTO AND ALONG P53 TO NQUTHU TAXI RANK AND RETURN.
12.31	2207GY2207GY00050414 - GRACE SUB TO MONDLO FROM GRACE SUB RANK TO MONDLO ALONG P411 AND RETURN.
12.32	2207GY2207GY00050415 - GRACE SUB TO DUNDEE FROM GRACE SUB RANK TO DUNDEE, INTO AND ALONG P54, LEFT INTO AND ALONG P34-2, INTO P33 INTO VICTORIA STREET, RIGHT INTO SMITH STREET, INTO THE DUNDEE TAXI RANK AND RETURN.
12.33	2207GY2207GY00050416 - GRACE SUB TO VRYHEID FROM GRACE SUB RANK TO VRYHEID, INTO AND ALONG P34-2, INTO KERK -CHURCH STREET, TO THE VRYHEID TAXI RANK AND RETURN,
12.34	2207GY2207GY00050417 - GRACE SUB TO KINGSLEY FROM GRACE SUB RANK TO KINGSLEY, INTO AND ALONG 154 TO BLOODRIVER, LEFT INTO P34-2, INTO P33, LEFT INTO KINGSLEY, INTO AN APPROVED TAXI RANK AND RETURN.
12.35	2207GY2207GY00050418 - GRACE SUB TO UTRECHT FROM GRACE SUB TAXI RANK, INTO AND ALONG F54, INTO R34 (P41), AND PROCEED TO UTRECHT, LEFT INTO UTRECHT TAXI RANK AND RETURN.



LGKZNG08-2022-MAY

REGION: ALL

Applicant: SC SITHOLE 3) ID NO. 6812120673084

Association: IZINGOLWENI TAXI OWNERS ASSOCIATION

Existing Licence Holder: MB SITHOLE 5)

ID NO. 6201055350084

Gazette Number: LGKZNG08-2022-MAY 2)

Applicant Address: 4) 7AKHENI STORE IZINGOLWENI

Existing Licence Holder Address: 6)

> IZINGOI WENI KWAZULU NATAL

Operating Licence Number: LGKZN1003000040 8)

1 X 14 (SEATED) + 0 (STANDING) 10)

Type of application: DECEASED TRANSFER 7)

Vehicle Type: MINIBUS 9) 11) Region: UGU-OGWINI

21008S21008S00050687 - IZINGOLWENI TO EDEN STORE 12.1

FROM IZINGOLWENI TAXI RANK TAKE 1284 TO EDEN STORE APPROVED TAXI RANK. OFFLOAD, LOAD AND RETURN ALONG THE FORWARD ROUTE IN

21008S21008S00050732 - FROM IZINGOLWENI TAXI RANK TAKE P284, TURN LEFT TO P57 ROAD AND INTO BIZANA TAXI RANK. OFFLOAD, LOAD AND 12.2 RETURN ALONG THE FORWARD ROUTE IN REVERSE.

12.3 21008S21008S00050736 - IZINGOLWENI TO ORIBI FLATS

FROM IZINGOLWENI TAXI RANK TURN TO N2-22 ORIBI FLATS AND RETURN ALONG THE SAME ROUTE.

12.4 21008S2100HE10050765 - IZINGOLWENI TO PORT SHEPSTONE TAXI RANK.

FROM IZINGOLWENI TAXI RANK TAKE P284, THEN TURN LEFT TO N2-22 STRAIGHT THROUGH TO PORT SHEPSTONE TAXI RANK AND RETURN ALONG THE SAME ROUTE

12.5 21008S21008S00050769 - IZINGOLWENI TO THONJENI / MAHLABATHINI.

FROM IZINGOLWENI TAXI RANK, TURN LEFT TO №-22, TURN RIGHT TO D860 TO THONJENI / MAHLABATHINI AND RETURN ALONG THE SAME ROUTE.

12.6 21008S21008S00050773 - IZINGOLWENI TO THUNGWA TAXI RANK.

FROM IZINGOLWENI TAXI RANK TURN LEFT TO №-22, TURN RIGHT TO D1084 TO THUNGWA TAXI RANK. OFFLOAD, LOAD AND RETURN ALONG THE FORWARD ROUTE IN REVERSE.

12.7 2209WC2209WC00050609 - IZINGOLWENI TO GCILIMA BAMBULA

FROM APPROVED TAXI RANK IN IZINGOLWENI, INTO P284. PROCEED ALONG P284 INTO APPROVED TAXI RANK BAMBULA TAXI RANK, TURN LEFT TO P732 ROAD TO GCILIMA TAXI RANK, OFFLOAD, LOAD AND RETURN ALONG THE FORWARD ROUTE IN REVERSE.

12.8 22064C2206LS10050681 - IZINGOLWENI TO CHIBINI

FROM APPROVED TAXI RANK IN IZINGOLWENI TURN RIGHT INTO P284,INTO N2,TURN LEFT INTO P58, TO CHIBINI TAXI RANK. OFF LOAD, LOAD AND RETURN ALONG THE FORWARD ROUTE IN REVERSE.

21008S21004R10050684 - IZINGOLWENI TO DURBAN

FROM APPROVED TAXI RANK IN IZINGOLWENI, TURN LEFT INTO N2-22, AND TURN LEFT INTO M4. PROCEED ALONG M4 TO DURBAN APPROVED TAXI RANK. OFFLOAD, LOAD AND RETURN ALONG THE FORWARD ROUTE IN REVERSE.

21008S21008S00050709 - IZINGOLWENI RURAL TO HARDING 12.10

FROM IZINGOLWENI TAXI RANK TURN LEFT TO N2-22.PROCEED ALONG N2-22 INTO HARDING TAXI RANK.OFFLOAD, LOAD AND RETURN ALONG THE FORWARD ROUTE IN REVERSE.

12.9

12.11 21008S21008S00050719 - IZINGOLWENI TO MARGATE

FROM IZINGOLWENI TAXI RANK TAKE P284 AND TURN LEFT TO P732 AND STRAIGHT TO MARGATE TAXI RANK AND RETURN ALONG THE SAME ROUTE.



LGKZNG08-2022-MAY

REGION: ALL

1	Application	Number:	APP0140633
---	-------------	---------	------------

Applicant: SC SITHOLE 3) ID NO. 6812120673084

Association: IZINGOLWENI TAXI OWNERS ASSOCIATION

Existing Licence Holder: MB SITHOLE 5)

ID NO. 6201055350084

Gazette Number: LGKZNG08-2022-MAY 2)

Applicant Address: 4) 7AKHENI STORE IZINGOLWEN

Existing Licence Holder Address: 6)

IZINGOI WENI KWAZULU NATAL

Operating Licence Number: LGKZN1003001399 8)

> 1 X 15 (SEATED) + 0 (STANDING) 10)

Type of application: DECEASED TRANSFER 7)

Vehicle Type: MINIBUS 9) 11) Region: UGU-OGWINI

21008S21008S00050687 - IZINGOLWENI TO EDEN STORE 12.1

FROM IZINGOLWENI TAXI RANK TAKE 1284 TO EDEN STORE APPROVED TAXI RANK. OFFLOAD, LOAD AND RETURN ALONG THE FORWARD ROUTE IN

21008S21008S00050732 - FROM IZINGOLWENI TAXI RANK TAKE P284, TURN LEFT TO P57 ROAD AND INTO BIZANA TAXI RANK. OFFLOAD, LOAD AND 12.2

RETURN ALONG THE FORWARD ROUTE IN REVERSE

12.3 21008S21008S00050736 - IZINGOLWENI TO ORIBI FLATS FROM IZINGOLWENI TAXI RANK TURN TO N2-22 ORIBI FLATS AND RETURN ALONG THE SAME ROUTE.

12.4 21008S2100HE10050765 - IZINGOLWENI TO PORT SHEPSTONE TAXI RANK.

FROM IZINGOLWENI TAXI RANK TAKE P284, THEN TURN LEFT TO N2-22 STRAIGHT THROUGH TO PORT SHEPSTONE TAXI RANK AND RETURN ALONG

THE SAME ROUTE

12.5 21008S21008S00050769 - IZINGOLWENI TO THONJENI / MAHLABATHINI.

FROM IZINGOLWENI TAXI RANK, TURN LEFT TO №-22, TURN RIGHT TO D860 TO THONJENI / MAHLABATHINI AND RETURN ALONG THE SAME ROUTE.

12.6 21008S21008S00050773 - IZINGOLWENI TO THUNGWA TAXI RANK.

FROM IZINGOLWENI TAXI RANK TURN LEFT TO №-22, TURN RIGHT TO D1084 TO THUNGWA TAXI RANK. OFFLOAD, LOAD AND RETURN ALONG THE FORWARD ROUTE IN REVERSE.

12.7 2209WC2209WC00050609 - IZINGOLWENI TO GCILIMA BAMBULA

FROM APPROVED TAXI RANK IN IZINGOLWENI, INTO P284. PROCEED ALONG P284 INTO APPROVED TAXI RANK BAMBULA TAXI RANK, TURN LEFT TO P732 ROAD TO GCILIMA TAXI RANK, OFFLOAD, LOAD AND RETURN ALONG THE FORWARD ROUTE IN REVERSE.

12.8 22064C2206LS10050681 - IZINGOLWENI TO CHIBINI

FROM APPROVED TAXI RANK IN IZINGOLWENI TURN RIGHT INTO P284,INTO N2,TURN LEFT INTO P58, TO CHIBINI TAXI RANK. OFF LOAD, LOAD AND RETURN ALONG THE FORWARD ROUTE IN REVERSE.

21008S21008S00050709 - IZINGOLWENI RURAL TO HARDING FROM IZINGOLWENI TAXI RANK TURN LEFT TO N2-22, PROCEED ALONG N2-22 INTO HARDING TAXI RANK, OFFLOAD, LOAD AND RETURN ALONG THE

FORWARD ROUTE IN REVERSE

12.9

21008S21008S00050719 - IZINGOLWENI TO MARGATE 12.10

FROM IZINGOLWENI TAXI RANK TAKE 1284 AND TURN LEFT TO 1732 AND STRAIGHT TO MARGATE TAXI RANK AND RETURN ALONG THE SAME ROUTE.



LGKZNG09-2022-JUN

REGION: ALL

1) Application Number: APP0137297

Applicant:
BLUE PRINT TRAVEL AND TOURS

ID NO. 2020/892760/07

3)

Association: INNERCITY CIRCLE MINIBUS ASSOCIATION

5) Existing Licence Holder: Y KADER ID NO. 4507175126085

7) Type of application: NORMAL TRANSFER

9) Vehicle Type: MINIBUS

11) Region: DURBAN CENTRAL

Gazette Number: LGKZNG09-2022-JUN

4) Applicant Address: 1302 BISHOPSGATE 107 RUSSEL STREET DURBAN 4001

4092

6) Existing Licence Holder Address: 6 GEMINI CRESENT WOODHURST CHATSWORTH

8) Operating Licence Number: LGKZN1303000278

10) 1 X 15 (SEATED) + 0 (STANDING)

12.1 2206LS2206LS00053080 - DURBAN ALICE STREET AND MARKET TO DURBAN44 C&D POINT ROAD
FROM RANK NO. 44B, SOUTH SIDE OF ALICE STREET AND MARKET ROAD CORNER TO RANK NO. 44D IN POINT ROAD AT FISHER STREET OR TO RANK
44C INTO POINT ROAD AT SOUTHAMPTON STREET.

ALONG ALICE STREET, INTO OLD FORT ROAD, LEFT INTO NMR AVENUE OR STANGER STREET, RIGHT INTO SOMTSEU ROAD, RIGHT INTO BRICKHILL ROAD/PLAYFAIR ROAD, RIGHT INTO OLD FORT ROAD, LEFT INTO BRICKHILL ROAD, INTO POINT ROAD, INTO RANK44D ON POINT ROAD AT FISHER STREET OR PROCEED TO RANK 44C ONTO POINT ROAD AT SOUTHAMPTON STREET.

2)

FROM RANK 44A, SOUTH SIDE OF LEOPOLD STREET BEFORE MARKET ROAD TO RANK 44D INTO POINT ROAD AT FISHER STREET OR TO RANK44C INTO POINT ROAD AT SOUTHAMPTON STREET.

INTO MARKET ROAD, LEFT INTO WEST STREET, RIGHT INTO POINT ROAD INTO RANK44D ON POINT ROAD AT FISHER STREET OR PROCEED TO RANK 44C INTO POINT ROAD AT SOUTHAMPTON STREET.

OR

INTO MARKET ROAD, LEFT INTO WEST STREET, LEFT INTO POINT ROAD, INTO BRICKHILL ROAD, RIGHT INTO SOMTSEU ROAD, RIGHT INTO BRICKHILL ROAD/PLAYFAIR ROAD, RIGHT INTO OLD FORT ROAD, LEFT INTO BRICKHILL ROAD, INTO POINT ROAD, INTO RANK44D ON POINT ROAD AT FISHER STREET OR PROCEED TO RANK 44C INTO POINT ROAD AT SOUTHAMPTON STREET.

12.2 2206LS2206LS00053081 - DURBAN RANK 44D POINT ROAD TO DURBAN RANKS 44A & 44B
FROM RANK 44D IN POINT ROAD AT FISHER STREET TO RANKS44A AND 44B, ALONG POINT ROAD, LEFT INTO PINE STREET, RIGHT INTO RUSSELL
STREET, LEFT INTO LEOPOLD STREET, [TO RANK44A ON, LEOPOLD STREET

OR

INTO CANONGATE ROAD, RIGHT INTO WARWICK AVENUE, INTO CENTENARY ROAD, INTO MARKET ROAD, LEFT INTO ALICE STREET, TO RANI44B ON SOUTH EAST CORNER OF ALICE STREET AND MARKET ROAD.
OR

ALONG POINT ROAD, INTO BRICKHILL ROAD, LEFT INTO SOMTSEU ROAD, LEFT INTO - STANGER STREET, INTO PRINCE ALFRED STREET, RIGHT INTO ORDINANCE ROAD INTO LEOPOLD STREET TO RANK 44A ON LEOPOLD STREET.

OR

FROM SOMTSUE ROAD LEFT INTO NMR AVENUE INTO WALNUT ROAD RIGHT INTO ORDINANCE ROAD- INTO LEOPOLD STREET – TO RANK 44A ON LEOPOLD STREET NEAR BEREA STATION

OR

LEOPOLD STREET, RIGHT INTO WARWICK AVENUE, INTO CENTENARY ROAD, "U" TURN BEFORE SYDENHAM ROAD BACK INTO CENTENARY ROAD, INTO MARKET ROAD, LEFT INTO ALICE STREET, TO RANK44B ON SOUTH EAST CORNER OF ALICE STREET AND MARKET ROAD.

FROM RANK 44C IN POINT ROAD AT SOUTHAMPTON STREET TO RANKS44A AND 44B.
ALONG POINT ROAD, INTO SHEPSTONE STREET, RIGHT INTO BELL STREET, LEFT INTO PRINCE STREET, INTO GILLESPIE STREET, LEFT INTO WEST
STREET - INTO FAREWELL STREET, RIGHT INTO SMITH STREET, RIGHT INTO WARWICK AVENUE.

OR

RIGHT INTO POINT ROAD, INTO BRICKHILL ROAD, LEFT INTO SOMTSEU ROAD, LEFT INTO - STANGER STREET, INTO PRINCE ALFRED STREET.

OR

NMR AVENUE INTO WALNUT ROAD- RIGHT INTO ORDINANCE ROAD, INTO LEOPOLD STREET - TO RANK 44A ON LEOPOLD STREET NEAR BEREA STATION.

OR

RIGHT INTO WARWICK AVENUE, INTO CENTENARY ROAD, TURN RIGHT BEFORE SYDENHAM ROAD. BACK INTO CENTENARY ROAD, INTO MARKET ROAD, LEFT INTO ALICE STREET, TO RANK44B ON SOUTH EAST CORNER OF ALICE STREET AND MARKET ROAD.

OR

ALONG POINT ROAD, INTO SHEPSTONE STREET INTO MAZZEPA STREET, RIGHT WINDER STREET, LEFT INTO POINT ROAD, LEFT INTO PINE STREET, RIGHT INTO RUSSELL STREET, LEFT INTO LEOPOLD STREET TO RANK44A ON LEOPOLD STREET NEAR BEREA STATION -

OR

RIGHT INTO WARWICK AVENUE, INTO CENTENARY ROAD, "U"TURN BEFORE SYDENHAM ROAD BACK INTO CENTENARY ROAD, INTO MARKET ROAD, LEFT INTO ALICE STREET, TO RANK44B ON SOUTH EAST CORNER OF ALICE STREET AND MARKET ROAD.

NB: PASSENGERS TO BE PICKED UP/DROPPED OFF ALONG THE ROUTE, ONLY AT TAXI STOPS PROVIDED

3)



GAZETTE

LGKZNG09-2022-JUN

REGION: ALL

Application Number: APP0137602

Applicant: TM MATHONSI

ID NO. 9212195293081
Association: MPUMALANGA AND DISTRICT TAXI ASSOCIATION

Existing Licence Holder: VS MATHONSI 5)

ID NO. 5508035712089

Gazette Number: LGKZNG09-2022-JUN 2)

Applicant Address: 4) 3093 CLERMONT ROAD CLERNAVILLE

Existing Licence Holder Address: 6)

P O BOX11701 HAMMERSDALE KWAZULU NATAL KWA-ZULU NATAL 3700

Type of application: DECEASED TRANSFER AND NEW OPERATING 7) LICENCE

9) Vehicle Type: MINIBUS TAXI

Region: DURBAN WEST 11)

8) Operating Licence Number: LKNKZN0110918

1 X 9-16 (SEATED) + 0 (STANDING) 10)

12.1 22065P22068T10052032 - MPUMALANGA - PIETERMARITZBURG (VIA CHURCH STREET).

INBOUND: FROM MPUMALANGA, P385, N3, N3/P338 (UMLAAS ROAD) INTERCHANGE, N3, MARKET ROAD INTERCHANGE, N3, BHAMBATHA (GREYTOWN), CHURCH, MASUKWANA (EAST), BOOM STREET TO BOOM / RETIEF TAXI TERMINAL (KP@013).

OUTBOUND: FROM BOOM / TAXI TERMINAL (KP0013), BOOM STREET, MASUKWANA STREET (EAST), ECHO ROAD, ORTHMANN, NB, N3/P338 (UMLAAS ROAD), INTERCHANGE, N3, P385

ALTERNATIVE - INBOUND

(A) P385, N3, P418, CHURCH STREET, VR PLANK SQUARE (CAMPERDOWN TAXI RANK KPX0021, VR PLANK SQUARE, SHEPSTONE, BISHOP, P418, N3 / P338 (UMLAAS ROAD) INTERCHANGE, N3, MARKET ROAD INTERCHANGE, N3, BHAMBATHA (GREYTOWN), CHURCH STREET, MASUKWANA (EAST),

(B) P385, N3, P418, CHURCH STREET, VR PLANK SQUARE (CAMPERDOWN TAXI RANK KPX0021), VR PLANK SQUARE, SHEPSTONE, BISHOP, P418, N3 / P338 (UMLAAS ROAD), INTERCHANGE, N3, MARKET ROAD INTERCHANGE, N3, ARMITAGE, CHATTERTON, BOSHOFF, BOOM STREET, RETIEF STREET, PIETERMARITZ STREET, PINE STREET, BOOM STREET.

ALTERNATIVE - OUTBOUND.

(A) BOOM STREET, MASUKWANA (EAST), ECHO, ORTHMANN, N3, N3 / P338 (UMLAAS ROAD) INTERCHANGE, P418, CHURCH STREET, VR PLANK SQUARE, SHEPSTONE, BISHOP, P418, N3, P385.

ALONG MARKET ROAD, OFF-RAMP TO MARKET ROAD, ON-RAMP, ONLY OFFLOADING OF PASSENGERS IS PERMITTED. THE LOADING OF PASSENGERS ALONG THIS SECTION OF THE ROUTE IS NOT PERMITTED.

12.2 22065P22065F10052033 - MPUMALANGA - CAMPERDOWN.

INBOUND: FROM MPUMALANGA

ROUTE: P385, N3, P418, CHURCH STREET, VR PLANK SQUARE TO CAMPERDOWN TAXI RANK-ADJACENT TO CAMPERDOWN STATION (KPC0021).

OUTBOUND: FROM CAMPERDOWN TAXI RANK – ADJACENT TO CAMPERDOWN STATION (KPC0021) ROUTE: VR PLANK SQUARE, SHEPSTONE, BISHOP, P418, N3, P385 TO MPUMALANGA.

12.3 22065K22065K00052050 - CHARTER SERVICE.

FROM MPUMALANGA TAXI RANK TO POINT WITHIN THE PROVINCE OF KZN ONLY.NO PICKING UP OR SETTING DOWN OF PASSENGERS EN ROUTE



LGKZNG09-2022-JUN

REGION: ALL

1) Application Number: APP0139035

3) Applicant: L MKHIZE ID NO. 5006270346085

Association: CATOR-MANOR TAXI ASSOCIATION

5) Existing Licence Holder: NOT APPLICABLE

ID NO. NOT APPLICABLE

7) Type of application: NEW OPERATING LICENCE

9) Vehicle Type: MINIBUS TAXI

11) Region: DURBAN CENTRAL

2) Gazette Number: LGKZNG09-2022-JUN

4) Applicant Address: 159 GLEN ROAD WOODLANDS

6) Existing Licence Holder Address:

NOT APPLICABLE

8) Operating Licence Number: LKNKZN0123594

10) 1 X 9-16 (SEATED) + 0 (STANDING)

12.1 21004R21004R00047727 - CATO MANOR TO DURBAN

ROUTE 2

INWARD JOURNEY

FROM RANK NO. 70 (DURBAR ROAD) CATO MANOR TO DURBAN (VICTORIA STREET TAXI STOP)

FROM RANK NO.70 ON DURBAR ROAD, ALONG DUNBAR ROAD, RIGHT INTO WIGGINS ROAD, LEFT INTO BELLAIR ROAD, RIGHT INTO JAN SMUTS HIGHWAY, LEFT INTO BRICKFIELD ROAD, LEFT INTO RANDLES ROAD, LEFT INTO AN ONRAMP TO THE WESTERN FREEWAY (N), EASTBOUND, ALONG THE N3, LEFT INTO AN OFF-RAMP T BEREA ROAD NORTH, RIGHT INTO BOTANIC GARDENS ROAD, LEFT INTO BEREA ROAD SOUTH, INTO BEREA ROAD INTO WEST STREET LEFT INTO FILED STREET LEFT INTO QUEENS STREET RIGHT INTO VICTORIA STREET TO THE END OF POINT ON VICTORIA STREET OPPOSITE SOLDIERS WAY BUS RANK.

ALTERNATIVE - ROUTE

FROM RANK NO.70 ON DUNBAR ROAD ALONG DUNBAR ROAD, LEFT INTO BOOTH ROAD INTO FRANCOIS ROAD, LEFT INTO UMBILO ROAD [RIGHT INTO BEREA ROAD INTO WEST STREET OR INTO GALE STREET, RIGHT INTO MOORE ROAD, LEFT INTO WARWICK AVENUE (ALONG WARWICK AVENUE, LEFT INTO CANONGATE ROAD AND PROCEED TO CANONGATE SOUTH TAXI RANK) OR (RIGHT INTO WEST STREET)] - LEFT INTO FIELD STREET, LEFT INTO QUEEN STREET, RIGHT INTO VICTORIA STREET TO THE END POINT ON VICTORIA STREET OPPOSITE SOLDIERS WAY BUS RANK.

RESTRICTED FROM PICKING UP ALONG BEREA ROAD SOUTH AND WEST STREET

12.2 239GUT20018400047779 - PUTNEY PLACE (ENSIMBINI) TO DURBAN TAXI RANK

ENSIMBINI (PUTNEY PLACE) TO DURBAN (VICTORIA STREET TAXI STOP).

FROM THE STARTING POINT AT THE INTERSECTION OF NUBIAN AVENUE AND PUTNEY PLACE/STAFFORD CRESCENT, ALONG NUBIAN AVENUE, LEFT INTO BOROUGH ROAD, LEFT INTO DUNBAR ROAD, RIGHT INTO WIGGINS ROAD, LEFT INTO BELLAIR ROAD, RIGHT INTO JAN SMUTS HIGHWAY LEFT INTO BRICKFIELD ROAD, LEFT INTO AND LEFT INTO AN ON-RAMP TO THE WESTERN FREEWAY (N) EASTBOUND, ALONG THE N3, LEFT INTO AN OFF-RAMP TO BEREA ROAD NORTH, RIGHT INTO BOTANIC GARDENS ROAD, LEFT INTO BEREA ROAD SOUTH, INTO BEREA ROAD INTO WEST STREET, LEFT INTO FIELD STREET, LEFT INTO QUEENS STREET, RIGHT INTO VICTORIA STREET TO THE END POINT OF VICTORIA STREET OPPOSITE SOLDIER'S WAY BUS RANK.

ALTERNATIVE

FROM THE STARTING POINT AT THE INTERSECTION OF NUBIAN AVENUE AND PUTNEY PLACE/STAFFORD CRESCENT, ALONG NUBIAN AVENUE, RIGHT INTO BOROUGH ROAD, RIGHT INTO DUNBAR ROAD, LEFT INTO BOOTH ROAD, INTO FRANCOIS ROAD, LEFT INTO UMBILO ROAD (RIGHT INTO BEREA ROAD INTO WEST STREET OR INTO GALE STREET, RIGHT INTO MOORE ROAD, LEFT INTO WARWICK AVENUE (ALONG WARWICK AVENUE, LEFT INTO CANONGATE ROAD AND PROCEED TO CANONGATE SOUTH TAXI RANK) OR RIGHT INTO WEST STREET, LEFT INTO FIELD STREET, LEFT INTO QUEEN STREET, RIGHT INTO VICTORIA STREET TO THE END POINT ON VICTORIA STREET OPPOSITE SOLDIER'S WAY BUS RANK. INWARD JOURNEY - FROM ENSIMBINI (PUTNEY PLACE) TO DURBAN (CANONGATE SOUTH TAXI RANK)/FROM THE STARTING POINT AT THE INTERSECTION OF NUBIAN AVENUE AND PUTNEY PLACE/STAFFORD CRESCENT, ALONG NUBIAN AVENUE, LEFT INTO BOROUGH ROAD, LEFT INTO DUNBAR ROAD, RIGHT INTO WIGGINS ROAD, LEFT INTO AN ON-RAMP TO THE WESTERN FREEWAY(NS), EASTBOUND, ALONG THE NS, LEFT INTO AN OFF-RAMP TO BEREA ROAD NORTH, INTO OLD DUTCH ROAD, RIGHT INTO MARKET ROAD, RIGHT INTO LEOPOLD STREET, INTO CANONGATE ROAD SOUTH TAXI RANK.

RESTRICTED FROM PICKING UP ALONG BEREA ROAD SOUTH AND WEST STREET.

RETURN

FROM CANONGATE SOUTH TAXI RANK (DURBAN) TO: ENSIMBINI (PUTNEY PL.) INTO CANONGATE ROAD, INTO THE WESTERN FREEWAY, (S), WESTBOUND LEFT INTO AN OFF-RAMP TO BRICKFIELD ROAD, LEFT INTO BRICKFIELD ROAD, RIGHT INTO JAN SMUTS HIGHWAY, LEFT INTO BELLAIR ROAD, RIGHT INTO WIGGINS ROAD, LEFT INTO DUNBAR ROAD, RIGHT INTO BOROUGH ROAD, RIGHT INTO NUBIAN AVENUE AND PROCEED TO THE END POINT AT THE INTERSECTION OF NUBIAN AVENUE AND PUTNEY PLACE AND STAFFORD CRESCENT.

RETURN JOURNEY - FROM VICTORIA STREET TAXI STOP TO STARTING POINT: ENSIMB.



GAZETTE LGKZNG09-2022-JUN

REGION: ALL

12.3 21004R21004R00047783 - DURBAN METRO TO DURBAN METRO

INWARD JOURNEY

FROM RANK NO.70 (DUNBAR ROAD) CATO MANOR TO DURBAN (CANONGATE SOUTH TAXI RANK)

FROM RANK NO.70 ON DUNBAR ROAD, ALONG DUNBAR ROAD, RIGHT INTO WIGGINS ROAD, LEFT INTO BELLAIR ROAD, RIGHT INTO JAN SMUTS HIGHWAY, LEFT INTO BRICKFIELD ROAD, LEFT INTO RANDLES ROAD, LEFT INTO AN ON-RAMP TO THE WESTERN FREEWAY, (8), EASTBOUND, (N3), ALONG THE N3, LEFT INTO AN OFF-RAMP TO BEREA ROAD NORTH, ALONG BEREA ROAD NORTH, INTO OLD DUTCH ROAD, RIGHT INTO MARKET ROAD, RIGHT INTO MARKET ROAD, RIGHT INTO LAONONGATE ROAD AND PROCEED TO THE END POINT AT CANONGATE SOUTH TAXI RANK.

RETURN JOURNEY

FROM CANONGATE ROAD SOUTH TAXI RANK (DURBAN) TO STARTING POINT: RANK NO70 (DURBAR ROAD) CATO MANOR.

INTO CANONGATE ROAD, INTO WESTERN FREEWAY (NB), WESTBOUND, LEFT INTO AN OFF-RAMP TO BRICKFIELD ROAD, LEFT INTO BRICKFIELD ROAD, RIGHT INTO JAN SMUTS HIGHWAY, LEFT INTO BELLAIR ROAD, RIGHT INTO WIGGINS ROAD, LEFT INTO DUNBAR ROAD, ALONG DUNBAR ROAD AND PROCEED TO RANK NO:70 ON DUNBAR ROAD.

RETURN JOURNEY

FROM VICTORIA STREET TAXI STOP TO STARTING POINT: RANK NO70 (DUNBAR ROAD) CATO MANOR.

FROM PICK UP POINT ON VICTORIA STREET, RIGHT INTO QUEEN STREET, RIGHT INTO RUSSEL STREET, LEFT INTO LEOPOLD STREET, INTO CANONGATE ROAD, INTO THE WESTERN FREEWAY (NB) WESTBOUND, LEFT INTO AN OFF-RAMP TO BRICKFIELD ROAD, LEFT INTO BRICKFIELD ROAD, RIGHT INTO JAN SMUTS HIGHWAY, LEFT INTO BELLAIR ROAD, RIGHT INTO WIGGINS ROAD, LEFT INTO DUNBAR ROAD, ALONG DUNBAR ROAD AND PROCEED TO RANK NO:70 ON DUNBAR ROAD.

12.4 21004R21004R00047785 - CATO MANOR (DUNBAR ROAD) TO DURBAN (CANNON GATE SOUTH)
FROM RANK NO. 70 DUNBAR ROAD, ALONG DUNBAR ROAD, CROSS OVER BOOTH ROAD, INTO RIDGE VIEW ROAD, LEFT INTO SUNDERLAND ROAD,
LEFT INTO UMKUBAAN DRIVE, RETURN ALONG UMKUBAAN DRIVE, RIGHT INTO RIDGE VIEW ROAD, RIGHT INTO BOOTH ROAD, LEFT INTO BELLAIR
ROAD, AND PROCEED ALONG BELLAIR ROAD TO THE RANK ON BELLAIR ROAD, AND PROCEED ALONG BELLAIR ROAD, RIGHT INTO JAN SMUTS
HIGHWAY, LEFT INTO BRICKFIELD ROAD, LEFT INTO RANDLES ROAD, LEFT INTO AN ON-RAMP TO THE WESTERN FREEWAY (13), EASTBOUND, ALONG
THE N3, LEFT INTO AN OFF-RAMP TO BEREA ROAD NORTH INTO OLD DUTCH ROAD, RIGHT INTO MARKET STREET, RIGHT INTO LEOPOLD STREET,
INTO CANONGATE SOUTH TAXI RANK.

ALTERNATIVE

RIGHT INTO BOTANIC GARDENS ROAD, LEFT INTO BEREA ROAD SOUTH, INTO BEREA ROAD, INTO WEST STREET, LEFT INTO FIELD STREET, LEFT INTO QUEEN STREET, RIGHT INTO VICTORIA STREET TO THE END POINT ON VICTORIA STREET OPPOSITE SOLDIERS WAY BUS RANK AND RETURN AS PER 4.2 OR 4.4

RETURN

FROM VICTORIA STREET TAXI STOP TO STARTING POINT: RANK NO70 (DUNBAR ROAD) CATO MANORS.
FROM PICK UP POINT ON VICTORIA STREET, RIGHT INTO QUEEN STREET, RIGHT INTO RUSSEL STREET, LEFT INTO LEOPOLD STREET, INTO
CANONGATE ROAD INTO THE WESTERN FREEWAY (NB), WESTBOUND, LEFT INTO AN OFF-RAMP TO BRICKFIELD ROAD, LEFT INTO BRICKFIELD, RIGHT
INTO JAN SMUTS HIGHWAY, LEFT INTO BELLAIR ROAD, RIGHT INTO WIGGINS ROAD, LEFT INTO DUNBAR ROAD, ALONG DUNBAR ROAD AND PROCEED
TO RANK NO: 70 DUNBAR.

INTO GALE STREET, RIGHT INTO MOORE ROAD, LEFT INTO WARWICK AVENUE, [ALONG WARWICK AVENUE, LEFT INTO CANONGATE ROAD AND PROCEED TO CANONGATE SOUTH TAXI RANK] AND RETURN AS PER4.2

FROM CANONGATE SOUTH TAXI RANK, INTO CANONGATE ROAD, INTO WESTERN FREEWAY N, WESTBOUND, LEFT INTO CANONGATE ROAD, INTO AN OFF-RAMP TO BRICKFIELD ROAD, RIGHT INTO JAN SMUTS HIGHWAY, LEFT INTO BELLAIR ROAD PROCEED LEFT INTO BOOTH ROAD, LEFT INTO RIDGE VIEW ROAD, LEFT INTO SUNDERLAND ROAD, LEFT INTO UMKUBAAN DRIVE, RETURN ALONG UMKUBAAN DRIVE, RIGHT INTO RIDGE VIEW ROAD, ACROSS BOOTH ROAD INTO DUNBAR ROAD AND PROCEED TO RANK NO. 70 ON DUNBAR ROAD.



LGKZNG09-2022-JUN

REGION: ALL

Application Number: APP0139150

Applicant: ME SIKHAKHANE 3) ID NO. 8511135387080 Association: NOT AVAILABLE

Existing Licence Holder: NOT APPLICABLE 5)

ID NO. NOT APPLICABLE

Type of application: NEW OPERATING LICENCE

Vehicle Type: OTHER

Region: KING CETSHWAYO 11)

Gazette Number: LGKZNG09-2022-JUN 2)

4) **Applicant Address: ESIKHAWINI**

Existing Licence Holder Address: 6)

NOT APPLICABLE

8) Operating Licence Number: NOTAVAILABLE

1 X 0 (SEATED) 10)

KZPRERC2868178 - SCHOLARS AND THEIR PERSONAL EFFECTS:
SIKHAKHANE RESIDENCE, DUBE VILLAGE RESERVE TO MZINGWENYA PRIMARY SCHOOL.
STARTING POINT SIKHAKHANE RESIDENCE DUBE VILLAGE RESERVE AREA, TURN RIGHT TO JOIN UNNAMED ROAD THE PROCEED TO MOKOENA
RESIDENCE AND PICK UP 2 LEARNERS, PROCEED TO NCANANA RESIDENCE AND PICK UP 1 LEARNER, THEN FROM THERE PROCEED ON THE SAME
ROUTE, TURN LEFT TO JOIN MDLEBE MPUMA ROAD, PROCEED STRAIGHT SAS MKHOBOSA STORE, TURN RIGHT STILL ON MDLEBE MPUMA ROAD,
CONTINUE STRAIGHT, CROSS OVER THE ROBOT INTERSECTION AND PASS THE UMFOLOZI TVET COLLEGE, PROCEED THEN TURN LEFT ONTO
UNNAMED ROAD ENTERING BHEKIZWE RESERVE WARD 22, PROCEED STRAIGHT TO NSIBANDE RESIDENCE AND PICK UP 2 LEARNERS, PROCEED ON
THE SAME ROAD TO DUBE RESIDENCE AND PICK UP 2 LEARNERS, PROCEED AND TURN LEFT TO PICK UP 3 LEARNERS AT SIBIYA RESIDENCE FROM
THEN MAKE A U-TURN, PROCEED THEN TURN LEFT, STILL ON THE UNNAMED ROAD, CONTINUE STRAIGHT AND STOP AT MTHEMBU RESIDENCE AND
PICK UP 1 LEARNERE CONTINUE ON THE SAME ROAD AND STOP AT SHABALA RESIDENCE AND PICK LEARNER, MAKE A U-TURN, PROCEED
STRAIGHT BACK AND TURN LEFT TO JOIN MDLEBE MPUMA ROAD, PROCEED STRAIGHT PASS IZIMELE STORE, THEN TURN LEFT ONTO UNNAMED
ROAD, PROCEED STRAIGHT AT THE4 WAY STOP TURN LEFT AND JOIN F537 ROAD AND CONTINUE STRAIGHT INTO KWANDAYA RESERVE AREA, PASS
AMANDOSI PRIMARY SCHOOL, CONTINUE STRAIGHT THEN TURN LEFT TOTO UNNAMED ROAD, PROCEED TO THETHWAYOR RESIDENCE AND PICK UP2
LEARNERS CONTINUE STRAIGHT TO MASUKU RESIDENCE AND PICK UP3 LEARNER THEN MAKE A U-TURN, AND PROCEED BACK THEN TURN RIGHT TO
JOIN P537 ROAD AND CONTINUE STRAIGHT THEA TURN LEFT TONTO UNNAMED ROAD, PROCEED ON THE UNNAMED ROAD, THEN TURN RIGHT TO
JOIN P537 ROAD AND CONTINUE STRAIGHT THEA TURN RIGHT ON TON SEZI STREET, THEN TURN RIGHT TO DROP OFF 9 LEARNERS AT IMIZIKAYIFANI
PRIMARY SCHOOL AND THEN TURN BACK AND PROCEED STRAIGHT ON NOSEZI STREET, THEN TURN RIGHT ON DROP OFF 9 LEARNERS AT IMIZIKAYIFANI
PRIMARY SCHOOL AND THEN TURN BACK AND PROCEED STRAIGHT ON TOR SEZI STREET, THEN TURN RIG 12.1 OFF 6 LEARNERS AT MZINGWENYA PRIMARY SCHOOL



LGKZNG09-2022-JUN

REGION: ALL

Application Number: APP0139249

3) Applicant: MP MNCWANGO ID NO. 8511095301089 Association: NOT AVAILABLE

Existing Licence Holder: NOT APPLICABLE 5)

ID NO. NOT APPLICABLE

Type of application: NEW OPERATING LICENCE

Vehicle Type: OTHER

Region: KING CETSHWAYO 11)

Gazette Number: LGKZNG09-2022-JUN 2)

4) **Applicant Address: ESIKHAWINI**

Existing Licence Holder Address: 6)

NOT APPLICABLE

8) Operating Licence Number: NOTAVAILABLE

10) 1 X 0 (SEATED)

REGION: KING CETSHWAYO

KZPRERC2868031 - SCHOLARS AND THEIR PERSONAL EFFECTS:
H252 IMPANGELE STREET TO LITTLE JUNIOR TUTOR CENTRE
THE VEHICLE STARTS AT HOME H252 IMPANGELE STREET, TURN RIGHT ONTO UMABHENGANE STREET, CONTINUE STRAIGHT, TURN LEFT ONTO
ILANDA STREET, TURN RIGHT THEN LEFT ONTO UNNAMED ROAD, PASS THE RECREATIONAL AREA AND TURN RIGHT ONTO MAQINASE STREET THEN
TURN LEFT ONTO THENDELE STREET PROCEED STRAIGHT TO MESS THEN RECREATIONAL AREA AND TURN RIGHT ONTO MAQINASE STREET THEN
TURN LEFT ONTO THENDELE STREET FROCEED STRAIGHT TO MESS THEN RECREATIONAL AREA AND TURN RIGHT ONTO MAQINASE STREET, THEN
TURN LEFT ONTO THENDELE STREET, TURN LEFT ONTO MAQINASE STREET, THEN
TURN LEFT ONTO NEZAME STRAIGHT TURN RIGHT ONTO MAQINASE STREET, THEN TURN LEFT ONTO ONTO UNNAMED ROAD, PROCEED
STRAIGHT, TURN LEFT ONTO NYEZAME STREET, THEN RIGHT ONTO LWANDLE STREET, TURN RIGHT THEN LEFT ONTO MIDLEBE NTSHONA ROAD,
PROCEED STRAIGHT THEN TURN LEFT ONTO LIMPOMPO STREET, PROCEED STRAIGHT THEN LEFT ONTO MIDLEBE NTSHONA ROAD,
PROCEED STRAIGHT AND STOP AT J991 LIMPOMPO STREET AND PICK-UP 1 LEARNER, MAKE A U-TURN THEN PROCEED, TURN LEFT ONTO MYULANIS
STREET CONTINUE THE STOP AT J991 MYULANE STREET TO PICK-UP 2 LEARNERS, CONTINUE STRAIGHT STRUE STRAIGHT STRUE FOR THE STRAIGHT ONTO LIMPOMPO STREET AND PICK-UP 1 LEARNER, MAKE A U-TURN RIGHT ONTO THOKOZANI STREET,
PROCEED STRAIGHT TURN RIGHT ONTO MUZUKILLI STREET TO PICK-UP 2 LEARNERS, CONTINUE STRAIGHT, TURN RIGHT ONTO THOKOZANI STREET,
PROCEED STRAIGHT TURN RIGHT ONTO MUZUKILLI STREET THEN LEFT ONTO DADA STREET, THEN STOP AT 1996 IDADA STREET, TURN LEFT
ONTO LIMPOMPO STREET THEN TURN LEFT ONTO UMZWILLI STREET THEN LEFT ONTO MYULANIS
STREET, PROCEED STRAIGHT THEN RIGHT ONTO THOKOZO STREET, CONTINUE STRAIGHT, TURN RIGHT ONTO THOKOZO STREET, CONTINUE STRAIGHT STRUE STREET, CONTINUE STRAIGHT STRUE STREET AND STOP AT ZUNGUL
RESIDENCE TO PICK-UP 1 LEARNER PROCEED STRAIGHT HEN TURN LEFT ONTO MULE BE MYUND AND STREET THEN RIGHT
ONTO MULE STRAIGHT STRAIGHT STRAIGHT STRAIGHT STRAIGHT STRAIGHT 12.1



12.15

KZPRERC2762926 - JOZINI TO HLUHLUWE

GAZETTE

LGKZNG09-2022-JUN

REGION: ALL

	Province of Kwazulu-Natal		
1)	Application Number: APP0139596	2)	Gazette Number: LGKZNG09-2022-JUN
3)	Applicant: NE QWABE ID NO. 6806120410083 Association: MASIBAMBISANE TAXI OWNERS ASSOCIATION	4)	Applicant Address: PO BOX 244 MKUZE 3965
5)	Existing Licence Holder: DB QWABE ID NO. 5607115735083	6)	Existing Licence Holder Address: PO BOX 244 MKUZE KWAZULU-NATAL 3965
7)	Type of application: DECEASED TRANSFER	8)	Operating Licence Number: LGKZN0603000692
9)	Vehicle Type: MINIBUS	10)	1 X 15 (SEATED) + 0 (STANDING)
11)	Region: UMKHANYAKUDE		
12.1	KZPRERC2762240 - JOZINI TO MBAZWANA		
	FROM JOZINI TAXI RANK TO MBAZWANA TURN RIGHT INTO P444, TURN F SAME ROUTE.	RIGHT INTO	P444 TO MBAZWANA AND RETURN, PICK AND DROP USING THE
12.2	KZPRERC2762289 - JOZINI TO MSELENI		
	FROM JOZINI TAXI RANK TO MSELENI TURN RIGHT INTO P444 TO MSELE ROUTE.	NI D1885 PI	CK AND DROP AND RETURN, PICK AND DROP USING THE SAME
12.3	KZPRERC2762338 - JOZINI TO KWAJOBE		
	FROM JOZINI TAXI RANK TO KWAJOBE TURN RIGHT INTO P444 TURN RIG OFF USING THE SAME ROUTE.	SHT INTO D	320 TO KWAJOBE PICK AND DROP AND RETURN BACK AND DROP
12.4	KZPRERC2762387 - JOZINI TO GUJINI		
	FROM JOZINI TAXI RANK TO GUJINI TURN RIGHT INTO A1138 GUJINI PICK	K AND DROF	P AND RETURN USING THE SAME ROUTE.
12.5	KZPRERC2762436 - JOZINI TO MHLEKAZI		
12.6	FROM JOZINI TAXI RANK TO MHLEKAZI MKUZE P-2-8 TURN LEFT INTO D1 KZPRERC2762485 - JOZINI TO VELAKUKHANYA	1887 TO MHI	LEKAZI AND RETURN ON THE SAME ROUTE PICK AND DROP.
12.0	FROM JOZINI TAXI RANK TO VELAKUKHANYA MKUZE № TURN LEFT INTO D464 TURN LEFT INTO D464 TURN RIGHT INTO P2-8 TURN LEFT INTO A1160		
12.7	TURN RIGHT INTO A1153 TO VELAKUKHANYA AND RETURN PICK AND DROP ON THE SAME ROUTE. KZPRERC2762534 - JOZINI TO TSHANENI		
	FROM JOZINI TAXI RANK TO TSHANENI P2-8 TURN RIGHT INTO P236 TUR SAME ROUTE.	RN LEFT INT	O D1823 TO MAVELA PICK AND DROP AND RETURN USING THE
12.8	KZPRERC2762583 - JOZINI TO MAVELA		
	FROM JOZINI TAXI RANK TO MAVELA STORE P2-8 TURN RIGHT INTO P23I DROP ON THE SAME ROUTE.	6 TURN LEF	T INTO K1823 TO MAVELA PICK AND DROP AND RETURN PICK AND
12.9	KZPRERC2762632 - JOZINI TO PONGOLA		
	FROM JOZINI TAXI RANK TO PONGOLA TURN LEFT FROM TAXI RANK ST RETURN USING THE SAME ROUTE.	RAIGHT ANI	D TURN RIGHT INTO 1/2 TO PONGOLA TOWN PICK AND DROP AND
12.10	KZPRERC2762681 - JOZINI TO KWASIKHEMELELE		
	FROM JOZINI TAXI RANK TO KWASIKHEMELELE JOZINI Nº TURN RIGHT P522 TURN RIGHT INTO P449 LEFT D9 TURN D1834 AND GO STRAIGHT TO KWASIKHEMELELE PICK AND DROP AND RETURN USING THE SAME ROUTE.		
12.11	KZPRERC2762730 - JOZINI TO EKUHLEHLENI		
	FROM JOZINI TAXI RANK TO EKUHLEHLENI JOZINI N2 TURN RIGHT P522 CLINIC PICK AND DROP AND RETURN USING THE SAME ROUTE.	BHAMBANA	NA TURN LEFT P443 TO D1841 TURN LEFT TO D1911 EKUHLEHLENI
12.12	KZPRERC2762779 - JOZINI TO MANYISENI		
	FROM JOZINI TAXI RANK TO MANYISENI CLINIC JOZINI № TURN RIGHT A AND DROP AND RETURN USING THE SAME ROUTE.	at Bhambai	NANA TURN LEFT INTO R443 TO D1841 TO MANYISENI CLINIC PICK
12.13	KZPRERC2762828 - JOZINI TO INGWAVUMA		
	FROM JOZINI TAXI RANK TO INGWAVUMA JOZINI N2 TURN RIGHT INTO PERETURN USING THE SAME ROUTE.	522 BHAMBA	ANANA TURN LEFT INTO P443 TO INGWAVUMA PICK AND DROP AND
	JOZINI TO INGWAVUMA (ALTERNATIVE)		
	FROM JOZINI TAXI RANK TURN RIGHT INTO P522 TURN RIGHT INTO P522 DROP AND RETURN USING THE SAME ROUTE.	TURN LEF	FINTO D850 TURN LEFT INTO D1837 TO INGWAVUMA PICK AND
12.14	KZPRERC2762877 - JOZINI TO NDUMO		
	FROM JOZINI TAXI RANK TURN RIGHT INTO P522 BHAMBANANA TURN RI RETURN WITH PASSENGERS ON THE SAME ROUTE.	IGHT INTO F	443 TURN LEFT INTO P435 UP TO NDUMO PICK AND DROP AND
40.45	KZDDEDCOZGOGG JOZINI TO LILLILI LIME		

FROM JOZINI TAXI RANK TURN LEFT SRAIGHT WITH JOZINI ROAD AND ON N2 TURN LEFT STRAIGHT TO HLUHLUWE TAXI RANK AND RETURN WITH PASSENGERS USING THE SAME ROUTE.



LGKZNG09-2022-JUN REGION: ALL

12.16	KZPRERC2762975 - JOZINI TO MTUBATUBA
	FROM JOZINI TO MTUBATUBA TAXI RANK USING EAGLE TURN LEFT ON Nº TURN LEFT INTO R102 TO MTUBATUBA AND RETURN WITH PASSENGER USING THE SAME ROUTE.
12.17	KZPRERC2763024 - JOZINI TO EMPANGENI
	FROM JOZINI TAXI RANK TURN LEFT INTO P522 TURN LEFT INTO N2 STRAIGHT PASS HLUHLUWE, MTUBATUBA STRAIGHT THEN TURN RIGHT INTO P475 STRAIGHT AND TURN LEFT INTO MAIN ROAD THEN TURN RIGHT INTO TANNER ROAD UP TO B-RANK TAXI RANK AND RETURN WITH PASSENGERS USING THE SAME ROUTE.
12.18	KZPRERC2763073 - JOZINI TO MKHUZE
	FROM JOZINI TAXI RANK LEFT INTO N2 TAKE LEFT INTO KINGFISH LEFT INTO KLEBE UP TO MKHUZE TAXI RANK AND RETURN WITH PASSENGERS USING THE SAME ROUTE.
12.19	KZPRERC2763122 - JOZINI TO KWANGWANASE
	FROM JOZINI TAXI RANK TURN RIGHT INTO P522 IN T-JUCTION TURN RIGHT INTO P443 STRAIGHT TO KWANGWANASE TAXI RANK AND RETURN WITH PASSENGERS USING THE SAME ROUTE.
12.20	KZPRERC2763171 - JOZINI TO CALTONVILLE
	FROM JOZINI TAXI RANK TURN LEFT INTO P522, TURN RIGHT INTO N2 STRAIGHT PASS PONGOLA STRAIGHT PASS PIET RITIEF PASS ERMELO JOIN N7 TURN RIGHT INTO N3 STRAIGHT, TURN LEFT INTO R29 STRAIGHT PASS KLERSDORP THEN TURN RIGHT INTO R23 UP TO CARLTONVILLE AND RETURN WITH PASSENGERS USING THE SAME ROUTE.
12.21	KZPRERC2763220 - JOZINI TO JOHANNESBURG
	FROM JOZINI TAXI RANK TURN LEFT INTO P522 TURN RIGHT INTO N2 STRAIGHT INTO PONGOLA, PIET RETIEF TURN RIGHT TO R23, TURN LEFT TO MURRAY STREET R29 TO BETHAL, TRICHARD, KINROSE DEVON SPRINGS, TURN RIGHT R51, PAUL KRUGER HOOFWEG, TURN LEFT TO VOORTREKKER TO BENONI RANK, TURN LEFT TO R21 TO BOKSBURG TURN RIGHT TO R29, OR ERMELO, JOIN N17 STRAIGHT THEN TURN RIGHT INTO N3 STRAIGHT, TURN RIGHT INTO M2, TURN LEFT INTO RISSIK AND THEN TURN RIGHT DEVILLIERS TO PARK CITY AND RETURN OR TURN TO JOE SLOVO TURN LEFT TO WOLMARANE TURN LEFT HARRISSON TURN LEFT DEVILLIERS TO PARK CITY AND RETURN WITH PASSENGERS.
	JOZINI TO JOHANNESBURG (ALTERNATIVE)
	FROM JOZINI TAXI RANK TURN LEFT INTO P522 TURN RIGHT INTO N2 STRAIGHT INTO PONGOLA, PIET RETIEF TURN RIGHT TO R23, TURN LEFT R21 THEN TURN RIGHT R11, TURN LEFT TO MURRAY STREET R29 TO BETHAL, TRICHARD, KINROSE ALENDRA AND SPRINGS N17 TURN RIGHT VYFDELAAN R29, TURN RIGHT R51PAUL KRUGER HOOFWEG TURN LEFT TO BENONI R29 TURN LEFT TO VOORTREKKER STRAIGHT TO BENONI TAXI RANK TURN TO PIANTATION STREET M2, TURN LEFT TO RISSIK TURN RIGHT DEVILLIES TO PARK CITY IN JOHANNESBURG OR TURN LEFT JOE SLOVO, TURN LEFT TO WOLMARNE AND TURN LEFT HARRISSION TO DE VILLIES TO PARK CITY IN JOHANNESBURG AND RETURN WITH PASSENGERS USING THE SAME ROUTES.
12.22	KZPRERC2763269 - JOZINI TO ULUNDI
	FROM JOZINI TAXI RANK TURN LEFT INTO P522 TURN LEFT INTO N2 THEN TURN RIGHT INTO R618, TURN RIGHT INTO R66 STRAIGHT AND TURN RIGHT AGAIN IN PRINCESS MAGOGO UP TO ULUNDI TAXI RANK DROP OFF AND RETURN WITH PASSENGERS USING THE SAME ROUTE.
12.23	KZPRERC2763318 - JOZINI TO NONGOMA
	FROM JOZINI TAXI RANK TURN LEFT INTO P522, TURN LEFT ON N2 THEN TURN RIGHT INTO R618, TURN RIGHT INTO R66 UP TO NONGOMA TAXI RANK DROP OFF AND RETURN WITH PASSENGERS USING THE SAME ROUTE.
12.24	KZPRERC2763416 - JOZINI TO GOLELA
	FROM JOZINI TAXI RANK TURN LEFT INTO P522, TURN RIGHT INTO N2 AND TURN RIGHT INTO NO NAME ROAD GRAVELL ROAD UP TO GOLELA AND RETURN USING THE SAME ROUTE.
12.25	KZPRERC2763465 - JOZINI TO STANGER
	FROM JOZINI TAXI RANK TURN LEFT INTO P522, TURN RIGHT INTO N2 STRAIGHT THEN TURN LEFT INTO NO NAME ROAD AND TURN LEFT INTO STANGER UP TO STANGER TAXI RANK AND RETURN WITH PASSENGERS USING THE SAME ROUTE.
12.26	KZPRERC2763514 - JOZINI TO MABIBI
	FROM JOZINI TAXI RANK TURN RIGHT INTO P532, TURN RIGHT INTO P449 AND TURN LEFT INTO D9, TURN RIGHT INTO 1850 UP TO MABIBI AND RETURN USING THE SAME ROUTE.
12.27	KZPRERC2763563 - JOZINI TO EBUHLENI
	FROM JOZINI TAXI RANK TURN LEFT INTO P522 TURN LEFT INTO N2 THEN TURN LEFT INTO R618, TURN LEFT INTO D180, TURN RIGHT INTO D240, TURN RIGHT D1812 PICK AND DROP UP TO EBUHLENI AND RETURN USING THE SAME ROUTE.
12.28	KZPRERC2763808 - JOZINI TO MKHONJENI
	FROM JOZINI TAXI RANK TURN RIGHT INTO P522, TURN RIGHT INTO P449 THEN TURN LEFT INTO D9 STRAIGHT UP TO MKHONJANENI PICK AND DROP AND RETURN BACK WITH PASSENGERS.
12.29	KZPRERC2763759 - JOZINI TO MANABA
	FROM JOZINI TAXI RANK TURN RIGHT INTO P522 TURN RIGHT INTO P449 THEN TURN LEFT INTO D9, TURN RIGHT INTO D1850 TURN RIGHT INTO D1882 UP TO MANABA PICK AND DROP AND RETURN USING THE SAME ROUTE AND RETURN WITH PASSENGERS.
12.30	KZPRERC2763710 - JOZINI TO BIVA KLEBE
L	FROM JOZINI TAXI RANK TURN RIGHT INTO P522, TURN RIGHT INTO P449 THEN TURN LEFT INTO D9, TURN RIGHT INTO D21 AND GO STRAIGHT UP TO BIZA PICK AND DROP AND RETURN USING THE SAME ROUTE.
12.31	KZPRERC2763661 - JOZINI TO MANGQUNGUBEZANA
	FROM JOZINI TAXI RANK TURN LEFT INTO P522, TURN LEFT INTO N2 THEN TURN LEFT INTO KING FISH, TURN RIGHT INTO P2/8 AND THEN TURN LEFT INTO D1887 UP TO MANGQUNGUBEZANA PICK AND DROP AND RETURN USING THE SAME ROUTE WITH PASSENGERS.
12.32	KZPRERC2763612 - JOZINI TO MASHAVANE
	FROM JOZINI TAXI RANK TURN RIGHT INTO P522 GO STRAIGHT UP TO T-JUNCTION THEN TURN LEFT INTO P443, TURN RIGHT INTO P1842 UP TO MASHAVANA PICK AND DROP AND RETURN WITH PASSENGERS USING THE SAME ROUTE.



GAZETTE LGKZNG09-2022-JUN

REGION: ALL

KZPRERC2763857 - JOZINI TO GERMISTON
FROM JOZINI TAXI RANK TURN LEFT INTO P522 TURN RIGHT INTO N2 PASS PONGOLA, PIET RETIEF, ERMELO JOIN N17 TURN RIGHT INTO R29 PASS BETHAL TRICHARD, KINROSS, LEANDRA JOIN R51 PAUL KRUGER HOUFWEG, TURN LEFT INTO R21 VOORTREKKER PASS BENONI TURN LEFT INTO R21 UP TO GERMISTONE TAXI RANK AND RETURN USING THE SAME ROUTE WITH PASSENGERS.
KZPRERC2763906 - JOZINI TO NQUTSHINI
FROM JOZINI TAXI RANK TURN LEFT INTO P522, TURN RIGHT INTO N2 TURN LEFT INTO ZULUNYANA THEN LEFT INTO R22, TURN RIGHT INTO D675 UP TO NQUTSHINI PICK AND DROP AND RETURN USING THE SAME ROUTE.
KZPRERC2763955 - JOZINI TO VRYHEID
FROM JOZINI TAXI RANK TURN LEFT INTO P522, TURN RIGHT INTO N2, TURN LEFT INTO R69, TURN LEFT INTO R66 THEN TURN RIGHT AT TOTAL GARAGE UP TO VRYHEID TAXI RANK DROP OFF AND RETURN BACK WITH PASSENGERS USING THE SAME ROUTE.
KZPRERC2764053 - JOZINI TO KLERKDORP
FROM JOZINI TAXI RANK TURN LEFT INTO P522, TURN RIGHT INTO N2 STRAIGHT TO PONGOLA, PIET RETIEF, ERMELO TURN RIGHT TO R23, TURN LEFT TO R21, TURN RIGHT TO R11, TURN LEFT TO MURRAY STREET, R29 TO BETHAL TURN LEFT TO R29 TRIOCHARD, KINROSE ALEXANDRA TURN LEFT TO R50, TURN RIGHT TO N17, TURN LEFT N3 TURN LEFT TO N12, TURN LEFT TO UNDERSON DROP OFF AND RETURN WITH PASSENGERS USING THE SAME ROUTE.
KZPRERC2764004 - JOZINI TO DURBAN
FROM JOZINI TAXI RANK TURN LEFT INTO P522, TURN LEFT INTO N2 PASS MKHUZE, HLUHLUWE, MTUBATUBA, RICHARDS BAY TURN RIGHT TO EMPANGENI, MTHUNZINI, GINGINDLOVU, STANGER, UMHLALI, SHAKASKRAAL, TONGAAT, VERULAM, MOUNT EDGECOMBE, AVOCA TO DURBAN AND RETURN WITH PASSENGERS USING THE SAME ROUTE.
KZPRERC2764102 - JOZINI TO WELKOM
FROM JOZINI TAXI RANK TURN LEFT INTO P522 TURN RIGHT INTO N2 STRAIGHT INTO PONGOLA, PIET RETIEF TURN RIGHT TO R23, TURN LEFT R21 THEN TURN RIGHT R11, TURN LEFT TO MURRAY STREET R29 TO BETHAL, TRICHARD, KINROSS, ALENDRA, DEVON, SPRING N17 TURN LEFT TO N3 THEN TURN LEFT TO N12 CALTONVILLE, POTCHEFSTROOM TO WELKOM TAXI RANK DROP OFF AND RETURN WITH PASSENGERS USING THE SAME ROUTE.
KZPRERC2764151 - JOZINI TO NDONSA
FROM JOZINI TAXI RANK TURN RIGHT INTO P522 TURN RIGHT TO P449 PICK AND DROP AND RETURN USING THE SAME ROUTE PICK AND DROP.
KZPRERC2764249 - JOZINI TO EKUKHANYENI
FROM JOZINI TAXI RANK TURN RIGHT INTO P522, TURN LEFT INTO P443 STRAIGHT UP TO BHAMBANANA TURN RIGHT TO D1842 PICK AND DROP AND RETURN ON THE SAME ROUTE.
KZPRERC2764298 - JOZINI TO EMANYISENI
FROM JOZINI TAXI RANK TURN RIGHT INTO P522 TURN LEFT INTO P443 TO D1841 MANYISENI CLINIC AND RETURN WITH THE SAME ROUTE PICK AND DROP.
KZPRERC2764347 - JOZINI TO BHAMBANANI
FROM JOZINI TAXI RANK TURN RIGHT INTO P522 STRAIGHT TURN LEFT INTO P443 BHAMBANANI THEN RIGHT INTO D2375 UP TO BHAMBANANI PICK AND DROP AND RETURN WITH PASSENGERS USING THE SAME ROUTE.
KZPRERC2764396 - JOZINI TO JOZINI MALL
FROM JOZINI TAXI RANK TURN RIGHT INTO P522 THEN TURN RIGHT ON THE T-JUNCTION STRAIGHT UP TO JOZINI MALL TAXI RANK PICK AND DROP AND RETURN USING THE SAME ROUTE.
KZPRERC2764445 - JOZINI TO MBOZA
FROM JOZINI TAXI RANK TURN RIGHT INTO 1522 TURN RIGHT INTO JOZINI MALL ROAD PASS MALL, TURN LEFT INTO 19834 STRAIGHT PASS MJINDI FARM GO STRAIGHT UP TO MBOZA PICK AND DROP AND RETURN USING THE SAME ROUTE.
KZPRERC2764494 - JOZINI TO MSIYANE
FROM JOZINI TAXI RANK TURN RIGHT INTO P522 STRAIGHT THEN TURN LEFT INTO D850 UP TO MSIYANE PICK AND DROP AND RETURN WITH PASSENGERS USING THE SAME ROUTE.
KZPRERC2764200 - JOZINI TO MABUYAKHULU
FROM JOZINI TAXI RANK TURN RIGHT INTO P522 TURN LEFT TO P443 TO MABUYAKHULU PICK AND DROP AND RETURN ON THE SAME ROUTE.
KZPRERC2763367 - JOZINI TO HLABISA



LGKZNG09-2022-JUN

REGION: ALL

Application Number: APP0139678

Applicant: PT ZONDI 3) ID NO. 6604125831084 Association: NOT AVAILABLE 2) Gazette Number: LGKZNG09-2022-JUN

4) **Applicant Address:** MZANE ROAD IMBALI **PMB** 3201

6)

Existing Licence Holder: NOT APPLICABLE **ID NO.** NOT APPLICABLE 5)

Existing Licence Holder Address: NOT APPLICABLE

Type of application: NEW OPERATING LICENCE 7)

Vehicle Type: MINIBUS 9)

Operating Licence Number: NOTAVAILABLE 8)

1 X 15 (SEATED) + 0 (STANDING) 10)

Region: UMGUNGUNDLOVU 11)

KZPRERC2867198 - SCHOLARS AND THEIR PERSONAL EFFECTS:
878 MZANE ROAD, IMBALI TO UNION PARK PRIMARY SCHOOL
START FROM 878 MZANE ROAD, IMBALI, I PICK-UP TWO CHILDREN FROM MZANE ROAD HOUSE NO.1428, TURN RIGHT IN THOTHOWE ROAD AND TAKE
LEFT WITH MTHOMBOTHI ROAD THROUGH TO MTHOTHI ROAD TO PICK-UP ONE LEARNER AT706 MTHOTHI ROAD, MAKE A U-TURN AND TAKE LEFT AT
MTHOMBOTHI ROAD GOING STRAIGHT IN FJ SITHOLE ROAD THEN I TURN LEFT MANDI ROAD, ANOTHER LEFT HLUHLUWE ROAD TO PICK-UP TWO
LEARNERS AT 1003 HLUHLUWE ROAD, TURN RIGHT TO MNQAYI ROAD AND GO STRAIGHT TO PICK-UP ONE LEARNER AT998 MNQAYI ROAD, TURN
LEFT TO MBHELEBHELE ROAD, RIGHT TO SIKOLE ROAD ENTERING SINKWAZI ROAD AND GO STRAIGHT TO SLANGSPRUIT, TURN RIGHT TO DORA
ROAD, TURN LEFT TO RICHMOND ROAD, GO STRAIGHT TURN RIGHT TO HAYNES ROAD AND TURN RIGHT TO PALMER ROAD TO PICK-UP ONE
LEARNER IN THIS ADDRESS 36 PALMER ROAD, GO STRAIGHT TURN RIGHT TO HAYNES ROAD TURN LEFT AND TURN RIGHT TO RICHMOND ROAD TO
ALEXANDRA ROAD GO STRAIGHT TURN LEFT TO CHEF ALBERT LUTHULI ROAD, TURN RIGHT TO GRECE STREET, LEFT TO ECHO ROAD TO
MOSUKWONE STREET, TURN RIGHT CHOTA MOTALA ROAD DROP TWO LEARNERS OF FORESTHILL PRIMARY SCHOOL AND GO STRAIGHT, TURN LEFT
TO BALHAMBRA WAY, TURN RIGHT JUPITER ROAD RIGHT TO DREAD ROAD LEFT TO O LYMPIC WAY TO REGINA ROAD GO STRAIGHT WITH REGINA
ROAD TURN RIGHT TO KHAN ROAD, TURN LEFT WITH UNION PLAN ROAD TO DATE ONE PROPER PRIMARY SCHOOL. ROAD TURN RIGHT TO KHAN ROAD, TURN LEFT WITH UNION PLAN ROAD DROP-OFF LEARNERS AT UNION PARK PRIMARY SCHOOL



LGKZNG09-2022-JUN

REGION: ALL

Application Number: APP0139952

Applicant: BM MSWELI 3) ID NO. 8006205331084

Association: KWAMNYANDU TAXI OWNERS ASSOCIATION

Existing Licence Holder: NOT APPLICABLE 5) ID NO. NOT APPLICABLE

Type of application: NEW OPERATING LICENCE Vehicle Type: MINIBUS

Region: NINGIZMU 2 11)

Gazette Number: LGKZNG09-2022-JUN 2)

Applicant Address: 4) 18 TERNWAY WOODHAVEN PARK YELLOWOOD PARK

Existing Licence Holder Address: 6)

NOT APPLICABLE

8) Operating Licence Number: LGKZN1203000281

10) 1 X 15 (SEATED) + 0 (STANDING)

12.1 2206QB21004R00049767 - UMLAZI SECTION Z TO DURBAN METRO

> FROM Z RANK JOIN ROAD 2403 TO PHASE 4.5.6.7.8, LEFT INTO ROAD 2456 INTO ROAD 2474 AND RETURN ALONG ROAD 2456, RIGHT INTO ROAD 2403, RIGHT INTO 107159, RIGHT INTO SOUTH SPINAL ROAD, TURN INTO (MR60), UMBUMBULU ROAD TO Y SECTION PHILANI AREA AND RETURN, TURN LEFT INTO MR60, RIGHT INTO ROAD 2103 U SECTION, TURN LEFT INTO ROAD 2108, RIGHT INTO MAYIBUYE DRIVE, TURN LEFT INTO GUM TREE CRESCENT, JOIN MAYIBUYE DRIVE AND PROCEED AS PER ROUTE5.

12.2 2206QB21004R00049768 - UMLAZI SECTION Z TO DURBAN METRO

> FROM Z RANK JOIN MKHIWANE STREET, LEFT INTO MAYIBUYE DRIVE, TURN RIGHT INTO ROAD1603, TURN RIGHT INTO UMDLEBE ROAD, RIGHT INTO BANANA ROAD, LEFT JOIN UMDLEBE ROAD, RIGHT INTO ROAD 1603 INTO ROAD 1703, 1702, UNIT 17, TURN RIGHT, JOIN MANGOSUTHU HIGHWAY AND PROCEED AS PER ROUTE 5.

12.3

2206QB21004R00049765 - UMLAZI SECTION Z TO DURBAN METRO FROM Z RANK, JOIN SPINAL ROAD, TURN RIGHT INTO SIMELNANE ROAD, TURN RIGHT INTO DINIZULU GROVE, TURN RIGHT INTO BHUBESI PLACE AA, TURN RIGHT INTO NGWENYA GROVE, TURN RIGHT INTO BOYI SIMELANE AVENUE, LEFT INTO MUGABE ROAD, LEFT INTO SOUTH SPINAL ROAD AND PROCEED AS PER ROUTE 5

12.4 2206QB21004R00049766 - UMLAZI SECTION Z TO DURBAN METRO

> FROM Z RANK, JOIN SOUTH SPINAL ROAD, TURN RIGHT INTO CHICAGO CRESCENT AA AND RETURN RIGHT INTO SOUTH SPINAL ROAD TO CC SECTION, SOUTH SPINAL ROAD, TURN INTO BHAMBATHA STREET, TURN INTO SHAKA CIRCLE (BB). TURN RIGHT INTO BHAMBATHA STREET, TURN LEFT INTO JEQE LN, TURN RIGHT INTO MAFUKUZELA STREET, TURN LEFT INTO MSQHOBOZA CRESCENT, TURN LEFT INTO MNYANDU ROAD, TURN RIGHT INTO NANDI ROAD, LEFT INTO MAFUKUZELA STREET, RIGHT INTO JEQE LN, LEFT INTO SOUTH SPINAL ROAD AND PROCEED AND PROCEED AS PER ROUTE 5.

125 2206QB21004R00049769 - UMLAZI SECTION Z TO DURBAN METRO

> 5.1. FROM Z RANK, JOIN SOUTH SPINAL ROAD, LEFT INTO ROAD 2631 INTO KING SENZANGAKHONA CLOSE AND RETURN RIGHT INTO SOUTH SPINAL ROAD, TURN RIGHT INTO ROAD 2403, INTO MAYIBUYE STREET, TURN LEFT INTO PHAMBILI ROAD, P SECTION, TURN RIGHT INTO MAYIBUYE DRIVE, TURN LEFT INTO ROAD 421 AND JOIN MANGOSUTHU HIGHWAY, V ROBOT, PASS EZIMBUZINI, PASS MSHIYENI HOSPITAL, PASS REUNION, JOIN \$80, JOIN M4 FREEWAY TO DURBAN INTO WEST STREET TO POINT ROAD, TURN LEFT INTO FIELD STREET, TURN LEFT INTO PINE STREET, ALONG KINGSGATE TO MARKET, TO RANK101/50 AND RETURN ALONG THE SAME ROUTE IN REVERSE.

> 5.2. FROM Z RANK JOIN MKHIWANE STREET, LEFT INTOMAYIBUYE DRIVE, TURN RIGHT INTO ROAD1603, INTOEPHRAIM MDALA INTO MAPHUMULO ROAD, RIGHT INTOMANGOSUTHU HIGHWAY TO SOUTH COAST ROAD PASS WEMA, MOBENI, CLAIRWOOD, LEFT INTO EDWIN SWALES VCDRIVE RIGHT INTO SARNIA ROAD, INTO UMBILO ROAD, RIGHTINTO BEREA ROAD, LEFT INTO WARWICK AVENUE, RIGHT INTO ALICE STREET, RIGHT INTO MARKET ROAD AND PROCEED TO MARKET RANK 101/50, AND RETURN.

> 5.3. FROM MANGOSUTHU HIGHWAY, RIGHT INTO ROAD NO.12 AND PROCEED TURNING LEFT INTO EZIMBUZINI TAXI RANK OR PROCEED JOINING OLD SOUTH COAST ROAD, RIGHT INTO SOUTH COAST ROAD, PROCEED TO JOIN M4 INKOSI ALBERTLUTHULI FREEWAY AND PROCEED TO RANK101/50.

5.4. FROM MANGOSUTHU HIGHWAY TURN LEFT INTO OFF RAMP "TO MSHIYENI HOSPITAL AND TURNING LEFT INTO AN ONRAMP TO MANGOSUTHU HIGHWAY INTO SOUTH COAST ROAD AND PROCEED TO THE M4 (INKOSI ALBERT LUTHULI FREEWAY). LEFT INTO MOORE ROAD OFF RAMP INTO WARWICK AVENUE, RIGHT INTO ALICE STREET, RIGHT INTO MARKET ROAD AND PROCEED TO RANKI01/50 ON MARKET ROAD.

5.5. FROM M4 RIGHT INTO WEST STREET INTO POINT ROAD, RIGHT "INTO BAY TERRACE, RIGHT INTO STANGER STREET, LEFT INTO ORDNANCE ROAD, INTO LEOPARD STREET, INTO WARWICK AVENUE, RIGHT INTO ALICE STREET, RIGHT INTO MARKET ROAD AND PROCEED TO RANKO1/50 ON MARKET ROAD AND RETURN SUBSTANTIALLY ALONG THE SAME ROUTE IN REVERSE.

5.6. FROM M4 LEFT INTO MOORE ROAD OFF RAMP INTO WARWICK "AVENUE, RIGHT INTO ALICE STREET, RIGHT INTO GREYSTREET, RIGHT INTO QUEEN STREET AND PROCEED TO RANK ON QUEEN OUTSIDE THE CATHEDRAL, RANK 101 AND RETURN SUBSTANTIALLY ALONG THE SAME ROUTE IN



LGKZNG09-2022-JUN

	Transport Province of KwaZulu-Natal		REGION: ALL
)	Application Number: APP0140001	2)	Gazette Number: LGKZNG09-2022-JUN
)	Applicant: M MTHETHWA	4)	Applicant Address:
,	ID NO. 8010035924084 Association: MTUBATUBA TAXI OWNERS L&L DISTANCE ASS.	,	PO BOX 108 MTUBATUBA 3935
)	Existing Licence Holder: MM MKHWANAZI ID NO. 5609285774082	6)	Existing Licence Holder Address: P.O BOX 3309 MTUBATUBA KWAZULU - NATAL
)	Type of application: NORMAL TRANSFER	8)	3935 Operating Licence Number: LGKZN0603000777
<i>)</i>)	Vehicle Type: MINIBUS	10)	1 X 15 (SEATED) + 0 (STANDING)
, 1)	Region: UMKHANYAKUDE	.0,	
2.1	2207TM22074410146169 - HLUHLUWE TO MTUBATUBA		
	FROM APPROVED TAXI RANK IN HLUHLUWE DAM TO APPROVED TAXI RANK IN MTUBATUBA VIA MVUTSHINI ON ROAD \$\mathbb{B}\$56 VIA MVUTSHINI DEEP TANK ETHEMPELINI, KWAMTHOLO SCHOOL, NIJIKIJELA, MPUKANE, GWABALANDA, DUTCH CHURCH, HLAZANE, THULASIBONE HIGH SCHOOL, MADANISHINI THEN JOIN ROAD P495 VIA OPHONDWENI, MGINIDI TEA ROOM, LINDOKUHLE STORE MSIZI LP SCHOOL THEN JOIN ROAD P235-1, GO STRAIGHT TO MTUBATUBA AND RETURN.		
2.2	22074422077Z10146175 - 29. MTUBATUBA TAXI RANK TO MKHUZE TAXI	RANK.	
	FROM APPROVED TAXI RANK IN MTUBATUBA TO APPROVED TAXI RAN		
	-1 STRAIGHT TO N2 ROAD THEN TURN RIGHT ON THE ROAD P234. PRO	OCEED STRAIG	GHT TO MKHUZE TAXI RANK AND RETURN
2.3	22074422074400146082 - BHEKUZULU TO MTUBATUBA	IIZ INI NATURA =	TIDA DACCENIZOCI THARETHE OTODE CORNAY THOR TO
	FROM APPROVED TAXI RANK IN BHEKUZULU TO APPROVED TAXI RAN ROAD P235 - VIA KWANINELA MANYAMFU,THANDANANI STORE STAIGH		
2.4	22074422074400146170 - MONZI TO MTUBATUBA		
	FROM APPROVED TAXI RANK MONZI ON ROAD P397 TO APPROVED TA		
2.5	JOIN ROAD P237AND TURN LEFT VIA PINE CAM SAFCOL, 121 BATTALIC 22074422074400146171 - MTUBATUBA TO KWANGWANASE	DN, NORDAZE	DIRECT AND RETURN.
	FROM MTUBATUBA TAXI RANK STRAIGHT TO JOHN ROSS HIGHWAY JOIN 1237 ROAD AND JOIN P235 - 1 STRAIGHT TO N2 ROAD PROCEED STRAIGHT IN N2 ROAD THEN TURN RIGHT ON ROAD P522-1 VIA JOZINI PROCEED STRAIGHT ON N2 ROAD THEN TURN RIGHT ON ROAD P522-1 VIA BHAMBANANA		
2.6	SIKHEMELELE, PHELANDABA DIRECT TO MANGUZI TAXI RANK AND RETURN. 22074422074400146173 - MTUBATUBA TO MBAZWANA.		
	FROM MTUBATUBA TAXI RANK STRAIGHT TO JOHN ROSS HIGHWAY JOIN 1237 ROAD AND JOIN P 235-1 STRAIGHT TO N2 ROAD AND TURN RIGHT PROCEED STRAIGHT AND JOIN P453 VIA HLUHLUWE PROCEED TO JOIN ROAD P2-8 AND TURN LEFT THEN TURN RIGHT TO JOIN ROAD P466-1 PROCEED STRAIGHT VIA LOWER MKHUZE AND PROCEED STRAIGHT TO P466-2 ROAD PROCEED STRAIGHT TO MBAZWANE TAXI RANK AND RETURN		
2.7	22074422074400146174 - NTAMU TO MTUBATUBA		
	FROM APPROVED TAXI RANK IN NTAMU STORE TO APPROVED TAXI R. ETHANDENI, EKWAKHENI SCHOOL AND TURN LEFT ON ROAD P235-1 T. RETURN.		
2.8	22074422074400146177 - PHAPHASI TO MTUBATUBA		
	FROM APPROVED TAXI RANK IN PHAPHASI TO APPROVED TAXI RANK IN MTUBATUBA. FROM R484 ROAD VIA MYAKAZA, NKOMBOSE, BHOBOZA, CROSS N2 ROAD AND JOIN ROAD P237 TURN LEFT ON RIVERVIEW ROAD AND TURN RIGHT TO JOIN INYATHI ROAD AND TURN RIGHT AGAIN TO JOIN JOHNROSS HIGHWAY AND GO STRAIGHT TO MTUBATUBA AND RETURN.		
2.9	22074422074400146178 - 31. FROM TAXI RANK IN BHEKAMANDLA TO TA		TUBATUBA.
	FROM APPROVED TAXI RANK IN BHEKAMANDLA TO APPROVED TAXI RANK IN MTUBATUBA, PASS MDUNGANDLOVU, ZAMOKUHLE BAR, KWANQIMULANE, TURN RIGHT ON N2, VIA EMASUNDWINI, MANGENEHLATHINI, KWAMKHONO, GO STRAIGHT AND TURN LEFT TO JOIN ROAD P235/1, HEADING TO MTUBATUBA DIRECT TO MTUBATUBA TAXI RANK AND RETURN.		
2.10	22074422074400146179 - 32. FROM TAXI RANK IN SHIKISHELA TO MTUB	BATUBA TAXI F	RANK.
	FROM APPROVED TAXI RANK IN SHIKISHELA TO APPROVED TAXI RAN KWAMADABULI, SPHONGO, TURN LEFT TO JOIN ROAD P235/1, DIRECT		
2.11	22074422074400146180 - 33. FROM APPROVED TAXI RANK IN MAZALA T	TO APPROVED	TAXI RANK IN MTUBATUBA.
	FROM APPROVED TAXI RANK IN MAZALA TO APPROVED TAXI RANK IN EMASUNDWINI, MONDI STRAIGHT, TURN LEFT AT NKODIBE INTERSEC		
2.12	22074422074400146182 - 34. FROM APPROVED TAXI RANK IN OGENGEL	LE TO APPRO	VED TAXI RANK IN MTUBATUBA.
	FROM APPROVED TAXI RANK IN OGENGELE TO APPROVED TAXI RANK PHUMLANI, SOLOMDONI, MTHETHWA, SIBHAYI STORE, NDLAZI, JOIN R		
2.13	22074I22074400147457 - ST LUCIA TO MTUBATUBA TAXI RANK		
	FROM APPROVED TAXI RANK IN ST LUCIA TO APPROVED TAXI RANK II AND RETURN (NO INTERMIEDIATE PASSENGERS TO BE CONVEYED).	N MTUBATUBA	A GO STRAIGHT ON ROAD 237 STRAIGHT TO MTUBA TAXI RANK
2.14	2207442207XJ10053397 - MTUBATUBA TO EMPANGENI.		
	3. FROM APPROVED TAXI RANK IN MTUBATUBA, TURN LEFT ON INYAT N2, TURN LEFT AND PROCEED STRAIGHT, TURN RIGHT TO JOIN ROAD B-RANK RETURN BACK ON TURNER ROAD, TURN LEFT ON R34. TURN I	R102, PROCE	ED STRAIGHT TO EMPANGENI, TAKE TURNER ROAD, STRAIGHT



LGKZNG09-2022-JUN REGION: ALL

12.15	2207442209QU10053396 - MTUBATUBA TO MANDENI
	FROM APPROVED TAXI RANK IN MTUBATUBA, TURN LEFT ON INYATHI ROAD, TURN LEFT ON RIVERVIEW ROAD, TURN RIGHT ON 1237 ROAD, JOIN N2, BEFORE EMPANGENI, TURN RIGHT, JOIN ROAD RI02, PASS EMPANGENI, PASS GINGINDLOVU, TURN RIGHT ON ROAD 1459, STRAIGHT TO MANDENI TAXI RANK AND RETURN.
	RESTRICTION: ONLY DROPPING OF PASSENGERS IS ALLOWED.
12.16	2207442207W310053398 - MTUBATUBA TO RICHARDS BAY
	FROM APPROVED TAXI RANK IN MTUBATUBA, TURN LEFT INYATHI ROAD, LEFT ON RIVERVIEW ROAD, TURN RIGHT ON \$237 ROAD, JOIN N2, TURN LEFT, PROCEED STRAIGHT, TURN RIGHT ON \$249, STRAIGHT TO ENSELENI, DROP AND PROCEED ON ROAD \$517,CROSS N2, JOIN \$231, STRAIGHT TO RICHARDS BAY AND RETURN.
12.17	22074422076I10053400 - MTUBATUBA TO NONGOMA.
	FROM APPROVED TAXI RANK IN MTUBATUBA TO APPROVED TAXI RANK IN NONGOMA, FROM MTUBATUBA TAXI RANK, JOIN INYATHI ROAD, TURN RIGHT ON RIVERVIEW ROAD, STRAIGHT TO JOIN ROAD P235/1, PASS HLABISA, NO PICKING UP ANDDROPPING OFF OF PASSENGERS, PROCEED STRAIGHT TO ROAD P235/1, PROCEED STRAIGHT TO NONGOMA TAXI RANK AND RETURN.
12.18	22074422074400053418 - NTONDWENI TAXI RANK TO MTUBATUBA TAXI RANK.
	FROM APPROVED TAXI RANK NTONDWENI TO APPROVED TAXI RANK IN MTUBTUBA PASS ZAMANI STORE ON ROAD 1995, DUMA SCHOOL, MEYIWA, BUTHELEZI, HLAZANE, SIKOTHINI STORE, NDIMANDE HIGH SCHOOL, WOZA STORE, EMBONGOLWENI AND KOIN RAOD D1913 TURN RIGHT PASS KHULEKANI STORE, NDIMANDE BRIDGE, SEBENZANATHI TEA ROOM, MANZAMNANDI SCHOOL, KHULEKANI STORE, NDIMANDE BRIDGE, SEBENZANATHI TEA ROOM, MANZAMNANDI SCHOOL, BHEKUMUSA CHURCH, QEDUMONA STORE, EZAGILENI, EMGANWINI EMKHUHLWINI, CROSS IHLAZANE RIVER STRAIGH TO JOIN NZ ROAD AND TURN RIGHT AT KWASQUMBE INTERSECTION THEN LEFT AT NKODIBE INTERSECTION TO JOIN ROAD P235/1DIRECT TO MTUBATUBA TAXI RANK.
12.19	22074422074400053407 - KWAMSANE TAXI RANK TO MTUBATUBA TAXI RANK
	FROM APPROVED TAXI RANK IN MTUBATUBA TO APPROVED TAXI RANK IN KWAMSANE TOWNSHIP FROM MTUBATUBA TAXI RANK, TURN LEFT ON INYATHI ROAD, TURN LEFT ON RIVERVIEW ROAD, THEN TURN RIGHT ON ROAD P237, TURN LEFT ON N2 ROAD PASS FOUR OF US, MKHONZA, EGUGULETHU SUPERMARKET KWAMKHONZA, TURN TO THE TAXI RANK AND RETURN NO RESTRICTION ON PICK UP AND DROP PASSENGERS.
12.20	22074422074400053406 - VULAMEHLO TAXI RANK TO MTUBATUBA TAXI RANK.
	FROM APPROVED TAXI RANK IN VULAMEHLO, PASS EMALANDA H.P.SCHOOL, EMAJUBENI, BHEKANI EZINGQAWENI, KWANSISANDE JOIN ROAD 1235, STRAIGHT TO MTUBATUBA TAXI RANK AND RETURN.
12.21	22074422074400053405 - RIVERVIEW TAXI RANK TO MTUBATUBA TAXI RANK.
	FROM APPROVED TAXI RANK IN RIVERVIEW TO APPROVED TAXI RANK IN MTUBATUBA, PROCEED ON RIVERVIEW ROAD, PASS MTUBATUBA PRIMARY SCHOOL, DIRECT TO MTUBATUBA TAXI RANK AND RETURN.
12.22	22074422074400053404 - PHAPHASI TAXI RANK TO MTUBATUBA TAXI RANK.
	FROM APPROVED TAXI RANK IN PHAPHASI TO APPROVED TAXI RANK IN MTUBATUBA, PASS BONGANI STORE, DUTCH REFORM CHURCH, KWASHANDL STORE, JOIN ROAD P484, VIA SWELIHLE STORE, ESIGQOKWENI, NKOMBOSE, MNYAKAZI, MDUNGE BUTCHERY, EMNGAMAZINI, FOUR OF US SERVICE STATION, CROSS N2 ROAD, JOIN P237, TURN LEFT ON RIVERVIEW ROAD, TURN RIGHT ON INYATHI ROAD, STRAIGHT TO MTUBATUBA TAXI RANK AND RETURN.
	ALTERNATIVE ROUTE
	FROM APPROVED TAXI RANK IN PHAPHASI TO APPROVED TAXI RANK IN MTUBATUBA. FROM R84 ROAD VIA MYAKAZA, NKOMBOSE, BHOBOZA, CROSS N2 AND JOIN ROAD P237 TURN LEFT ON RIVERVIEW ROAD AND TURN RIGHT TO JOIN INYATHI ROAD, AND TURN RIGHT AGAIN TO JOIN JOHNROSS HIGHWAY AND GO STRAIGHT TO MTUBATUBA TAXI RANK AND RETURN.
12.23	22074422074400053403 - SOMKHELE TAXI RANK TO MTUBATUBA TAXI RANK.
	FROM APPROVED TAXI RANK IN SOMKHELE TO APPROVED TAXI RANK IN MTUBATUBA, PROCEED STRAIGHT TO ROAD 1235/1, PASS MGWAZENI SCHOOL, MGEZA, NKWALINI, MDOLOMBA, NINELA MANYAMFO, THANDANANI STORE, ZAKHE BOTTLE STORE, MASUKU DIRECT TO MTUBATUBA TAXI RANK AND RETURN.
12.24	22074422074400053402 - 8. FROM KWAMAZIBUKO TAXI RANK TO MTUBATUBA TAXI RANK.
	FROM APPROVED TAXI RANK IN KWAMAZIBUKO TO APPROVED TAXI RANK IN MTUBATUBA, PASS ECHIBINI, PROCEED STRAIGHT ON £35/1, AND PASS MPUKUNYONI, MADIDA, EKUPHELENI, NKODIBE N2 INTERSECTION, ESKOM DIRECT TO MTUBATUBA TAXI RANK.
12.25	2207442207TM10053401 - 7. MTUBATUBA TO HLUHLUWE.
	FROM APPROVED TAXI RANK IN MTUBATUBA TO APPROVED TAXI RANK IN HLUHLUWE, FROM MTUBATUBA TAXI RANK, STRAIGHT TO JOHN ROSS HIGHWAY, JOIN ROAD 7827, TURN LEFT JOINING RIVERVIEW ROAD, TURN RIGHT AND PROCEED STRAIGHT JOINING N2 ROAD, PROCEED STRAIGHT JOINING P453, STRAIGHT TO HLUHLUWE TAXI RANK AND RETURN.
12.26	22074422074400053399 - MTUBATUBA TO HLABISA
	FROM APPROVED TAXI RANK IN MTUBATUBA TO APPROVED TAXI RANK IN HLABISA, FROM MTUBA TAXI RANK GO STRAIGHT, JOIN JOHN ROSS HIGHWAY, TURN LEFT JOIN ROAD P237, TURN RIGHT, JOIN ROAD P235-1, PROCEED STRAIGHT TO HLABISA AND RETURN.
12.27	22074422074400147455 - NKUNDUSI TAXI RANK TO MTUBATUBA TAXI RANK
	FROM APPROVED TAXI RANK IN NKUNDUSI, JOIN ROAD D1992 TO APPROVED TAXI RANK IN MTUBATUBA, PASS NKUNDUSI, QAKWINI, MFEKAYI, EMPANGENI, JOIN ROAD P380, TURN RIGHT TO JOIN N2 ROAD AND TURN LEFT ON ROAD P237, NQIMULANE, TURN RIGHT ON JOHN ROSS HIGHWAY, STRAIGHT TO MTUBATUBA TAXI RANK AND RETURN.
12.28	22074422074400053413 - MACHIBINI TO MTUBATUBA TAXI RANK
	FROM APPROVED TAXI RANK IN SIYEMBENI TO APPROVED TAXI RANK IN MTUBATUBA, ROAD 1857 PASS NKONYANE H.P.SCHOOL, EMANDLENI STORE, GUGULETHU STORE, MLAMULI L.P. SCHOOL, GO STRAIGHT AND JOIN P235/1 ROAD AND TURN RIGHT VIA BHEDANGAYE, QUBUKA, MGXANYINI, ESIGQOGQOGQWENI, GO STRAIGHT TO MTUBATUBA, TURN RIGHT ON JOHN ROSS HIGHWAY, DIRECT TO MTUBATUBA TAXI RANK AND RETURN



LGKZNG09-2022-JUN REGION: ALL

12.29	22074422074400053414 - GUNJANENI TAXI RANK TO MTUBATUBA TAXI RANK
	FROM APPROVED TAXI RANK IN GUNJANENI TO APPROVED TAXI RANK IN MTUBATUBA, FROM MTSHENGWANA, PASS KWADLAMINI, KWAMBUYISA, KWAMANQELE, KWANKANYEZI, EGOSPEL, KWAMAKOTI NGENZENI, KWAGUMBI, KWAMABHALANE, KWASHOZI, KWAMAFELENTWENI, JOIN ROAD R348 VIA EGEDENI ESQIWINI, GUNJANENI H.P.SCHOOL, KWAHLUMIZINQ, EMBENGENI, KWANKOSI, ESHESHEVENI, KWAZULU, KWADINGA, KWASHANGASE, KWAMANQELE, KWAFUKULA, EPARADAYISI, KWAZONDI, EPHAYINDINI, KWAQUBUKA, JOIN ROAD R35/1 PASS EMGXANYINI, ESIGQOGQOGQOWENI, GO STRAIGHT TO MTUBATUBA, TURN RIGHT JOHN ROSS HIGHWAY DIRECT TO MTUBA TAXI RANK AND RETURN
12.30	22074422074400053415 - MANANDINI TAXI RANK TO MTUBATUBA TAXI RANK
	FROM APPROVED TAXI RANK IN MANANDI TO APPROVED TAXI RANK IN MTUBATUBA, ROAD 1759 VIA KWANDODA, MTHIYANE, VUMASE, MNTAMBO, KWILIZA, JOIN N2 ROAD, TURN RIGHT PASS EMATSHALINI, KWAZULU, TURN LEFT ON ROAD 1235/1, TURN LEFT ON ROAD 1237 AND TURN RIGHT ON JOHN ROSS HIGHWAY, GO STRAIGHT TO MTUBATUBA TAXI RANK AND RETURN
12.31	22074422074400053416 - KWAMSHAYA TAXI RANK TO MTUBATUBA TAXI RANK
	FROM ROAD P484, PASS KWAMSHAYA SCHOOL, MBUYASE, MGENGE, GUMEDE, MPINGO, MDLETSHE, MKHIZE, SAGM CHURCH, NDLOVU MAJAMISA, MTHIYANE, ESIPHEKEPHEKENI, GEZINHLINIZIYO TRADING STORE, PASS BHOBOZA CROSS ROADS, GO STRAIGHT JOINING RIVERVIEW ROAD, TURN LEFT, STRAIGHT, TURN RIGHT ON INYATHI ROAD, RIGHT ON JOHN ROSS HIGHWAY, STRAIGHT TO MTUBATUBA TAXI RANK AND RETURN.
12.32	22074422074400053417 - MGASELA TAXI RANK TO MTUBATUBA TAXI RANK
	FROM APPROVED TAXI RANK IN MGASELA TO APPROVED TAXI RANK IN MTUBATUBA PASS MCHAKNWINI SCHOOL, KWAJUBISA STORE, ZENZELE, ETHAYINI, KWANDABANDABA AND JOIN RAOD D495 TURN RIGHT PASS KWAMAFULEKA CROSS ROAD, MNGOMEZULU, MCHAKWINI MARKET, MGUNDANDLOVU, HAMBANATHI STORE, KWANGQIMLANE MARKET THEN TURN LEFT AND JOIN RAOD P235/1 DIRECT TO MTUBATUBA TAXI RANK AND RETURN.



LGKZNG09-2022-JUN

REGION: ALL

Application Number: APP0140115

Applicant: SC DUMA 3) ID NO. 8209295367089 Association: NOT AVAILABLE

Existing Licence Holder: NOT APPLICABLE **ID NO.** NOT APPLICABLE 5)

Type of application: NEW OPERATING LICENCE 7)

Vehicle Type: MINIBUS 9)

Region: UMGUNGUNDLOVU 11)

2) Gazette Number: LGKZNG09-2022-JUN

4) **Applicant Address:** OFAFA LOCATION WARD 3 IXOPO 3276

Existing Licence Holder Address: 6)

NOT APPLICABLE

Operating Licence Number: NOTAVAILABLE 8)

1 X 15 (SEATED) + 0 (STANDING) 10)

KZPRERC2868570 - SCHOLARS AND THEIR PERSONAL EFFECTS:

KZPRERC2868570 - SCHOLARS AND THEIR PERSONAL EFFECTS:
HOUSE NO.UH120, OFAFA LOCATION TO IXOPO VILLAGE INTERNEDIATE SCHOOL
OFAFA LOCATION HOUSE NO.UH120 TURN LEFT TO JOIN D664 PROCEED STRAIGHT AT KHUBONI RESIDENCE PICK-UP2 LEARNERS PROCEED
STRAIGHT AT MKHIZE RESIDENCE PICK-UP LEARNERS PROCCED PASS OFAFA CHURCH PROCEED TURN RIGHT JOIN D174 PROCEED STRAIGHT AT
ZONDI RESIDENCE PICK-UP 3 LEARNERS PROCEED STRAIGHT PASS MNTUNGWA BUTCHERY PROCEED STARIGHT AT DUMA RESIDENCE PICK-UP
TWO LEARNERS PROCEED PASS THANDABANTU STORE PROCEED STRAIGHT TURN LEFT JON D12 PROCEED STRAIGHT AT KUNENE RESIDENCE
PICK-UP 2 LEARNERS PROCEED STARIGHT AT MWELI RESIDENCE PICK-UP3 LEARNERS STRAIGHT AT MIYA RESIDENCE PICK-UP3 LEARNERS
PROCEED STRAIGHT TURN RIGHT TO JOIN RSG PROCEED STRAIGHT PASS AMBLE IN HOTEL PROCEED STRAIGHT TURN RIGHT TO JOIN MARGARET
STREET PROCEED STRAIGHT PASS IXOPO PHARMACY PROCEED STRAIGHT PASS IXOPO PIGH COURT PROCEED STRAIGHT PASS UBUHLEBEZWE
MUNICIPALITY PROCEED STRAIGHT TURN LEFT TO JOIN MORNING SIDE ROAD PROCEED STRAIGHT TO IXOPO STATE AIDED PRIMARY SCHOOL DROP
OF 10 LEARNERS PROCEED STRAIGHT TURN LEFT TO JOIN MORNING RIGHT TO JOIN KHOSOMBA ROAD PROCEED STRAIGHT AT IXOPO VILLAGE
INTERMEDIATE SCHOOL DROP OFF 6 LEARNERS.

THEN GO BACK PARK THE VEHICLE AND WAIT FOR THE SCHOOL TO DEPARTURE AND USE THE SAME ROUTE IN THE AFRERNNON TO PICK-UP
LEARNERS AND DROP OF LEARNERS IN THIER HOME.



LGKZNG09-2022-JUN

REGION: ALL

1)	Application Number: APP0140292	2)	Gazette Number: LGKZNG09-2022-JUN	
3)	Applicant: N MKHIZE ID NO. 9804245807082 Association: NQETHO TAXI OWNERS ASSOCIATION	4)	Applicant Address: P.O. BOX 82 HILLCREST 3650	
5)	Existing Licence Holder: T MKHIZE ID NO. 5906105811080	6)	Existing Licence Holder Address: P O BOX 1091 LINKSHILLS KWAZULU NATAL KWA-ZULU NATAL 3652	
7)	Type of application: DECEASED TRANSFER AND NEW OPERATING LICENCE	8)	Operating Licence Number: LKNKZN017167	
9)	Vehicle Type: MINIBUS TAXI	10)	1 X 9-16 (SEATED) + 0 (STANDING)	
11)	1) Region: DURBAN WEST			
12.1	21004R2206RK00049725 - KWANGCOLISI/NQETHO TO PINETOWN			
	FROM NGWELE ROAD BECOMING FISCHER ROAD, THEN TURN RIGHT TO INANDA ROAD TOWARDS HILLCREST TAXI RANK AND DROP, TURN LEFT TO R103 OLD MAIN ROAD, LEFT INTO M13 PASS EMBERTON, GILLITTS, MAYTIME, KLOOF, LEFT INTO OLD MAIN ROAD, TURN RIGHT TO ANDERSON ROAD TAXI RANK PINETOWN AND RETURN ALONG THE SAME ROUTE IN REVRSE.			
12.2	21004R2206PE00049726 - NQETHO TO WATERFALL			

FROM NGWELE ROAD BECOMING FISHER ROAD, TURN RIGHT INTO BRAKENHILL ROAD PICK AND DROP, TURN RIGHT AGAIN INTO INANDA ROAD TO WATERFALL TAXI RANK ON INANDA ROAD, DROP AND PICK UP, AND RETURN ALONG THE SAME ROUTE IN REVERSE.



LGKZNG09-2022-JUN

REGION: ALL

Application Number: APP0140331

Applicant: L L MAPHALALA 3) ID NO. 6203245323088 Association: NOT AVAILABLE

Existing Licence Holder: NOT APPLICABLE **ID NO.** NOT APPLICABLE 5)

Type of application: NEW OPERATING LICENCE 7)

Vehicle Type: MINIBUS 9)

Region: UMGUNGUNDLOVU 11)

2) Gazette Number: LGKZNG09-2022-JUN

4) **Applicant Address:** 21 ADELAAR ROAD EAST WOOD 3201

Existing Licence Holder Address: NOT APPLICABLE 6)

Operating Licence Number: NOTAVAILABLE 8)

1 X 15 (SEATED) + 0 (STANDING) 10)

KZPRERC2868717 - SCHOLARS AND THEIR PERSONAL EFFECTS:

NC.21 ADELAAR ROAD TO EASTWOOD PRIMARY SCHOOL
FROM NO.21 ADELAAR ROAD TO EASTWOOD PRIMARY SCHOOL
FROM NO.21 ADELAAR ROAD TO EASTWOOD PRIMARY SCHOOL
FROM NO.21 ADELAAR ROAD AT7:00AM I TURN RIGHT TO ADELAAR ROAD, TURN LEFT TO STARLING STRAIGHT TO THEMBALIHLE FIRST TURN LEFT
NO NAME ROAD HOUSE NO.877 PICK-UP 1 CHILD AND AT NO.1319 PICK-UP 1 CHILD AND AT NO.1321 PICK-UP 1 CHILD ON THE SAME ROAD AT FOURWAY STOP TURN LEFT STRAIGHT UP NEXT TO TUCKSHOP TURN LEFT TO NO NAME ROAD AN NO.071 PICK UP 1 CHILD AND AT NO.1072 PICK-UP 1
CHILD AND GO BACK THE SAME ROAD UP TO THE FOUR-WAY STOP, TURN LEFT TO NO NAME ROAD NO.769 PICK-UP 1 CHILD COME BACK SAME ROAD
GO TO THE RIGHT, NO NAME ROAD NO.928 PICK-UP 1 CHILD ON THE SAME ROAD NO.895 PICK-UP 1 CHILD, GO BACK TO SAME ROAD TO STARLING NO 10 THE RIGHT, NO NAME ROAD NO.928 PICK-UP 1 CHILD ON THE SAME ROAD NO.895 PICK-UP 1 CHILD, GO BACK TO SAME ROAD TO STARLING NO.1303 PICK-UP 1 CHILD CARRY ON WITH STARLING TURN RIGHT ON KINGFISHER WHERE THE SCHOOL IS AND DROP-OFF CHILDREN AT EASTWOOD PRIMARY SCHOOL. STARTS ATT:00AM TO 7:30AM, PARK THE CAR AT NO.21 ADELAAR ROAD AT THE AFTERNOON STARTING AT14:00PM AND FINISH AT15:00PM USING THE SAME ROUTE.



LGKZNG09-2022-JUN

REGION: ALL

Application Number: APP0140350

Applicant: PR BINDA 3)

ID NO. 6101085111086 Association: ISIPINGO MOBENI TAXI ASSOCIATION

Existing Licence Holder: NOT APPLICABLE **ID NO.** NOT APPLICABLE 5)

Type of application: NEW OPERATING LICENCE 7)

Vehicle Type: MINIBUS 9)

Region: NINGIZMU 1 11)

2) Gazette Number: LGKZNG09-2022-JUN

Applicant Address: 4) 7 DELHOO LANE ISIPINGO HILLS

Existing Licence Holder Address: NOT APPLICABLE 6)

Operating Licence Number: LGKZN1103000425 8)

1 X 13 (SEATED) + 0 (STANDING) 10)

2206LS2206LS00053499 - ISIPINGO TO MOBENI 12.1

ISIPINGO TO MOBENI RAIN 32
FROM APPROVED MUNICIPALI RANK A IN ISIPINGO NORTH ONTO OLD MAIN ROAD ISIPINGO, RIGHT ONTO OLD SOUTH COAST ROAD, RIGHT ONTO SOUTH COAST ROAD DIRECT TO APPROVED MUNICIPAL RANK 32? IN MOBENI DROPPING AND PICKING PASSENGERS AND RETURN ALTERNATIVE ROUTE: 1.2. FROM APPROVED MUNICIPAL RANK 7A? IN ISIPINGO NORTH ONTO OLD MAIN ROAD ISIPINGO RIGHT ONTO POROSPECTON ROAD, LEFT ONTO SOUTH COAST ROAD, DIRECT TO APPROVED MUNICIPAL RANK 32? IN MOBENI DROPPING AND PICKING PASSENGERS AND RETURN.

2209WC2202JH00053500 - ISIPINGO TO CLAIRWOOD (HOSPITAL)
FROM APPROVED MUNICIPAL RANK A IN ISIPINGO NORTH ONTO OLD MAIN ROAD ISIPINGO, RIGHT ONTO PROSPECTON ROAD, LEFT ONTO SOUTH
COAST ROAD, LEFT ONTO PENDLE BURY ROAD, RIGHT ONTO LEICESTER, LEFT ONTO CROWE ROAD TO CLAIRWOOD HOSPITAL DROPPING AND 12.2 PICKING PASSENGERS AND RETURN.



LGKZNG09-2022-JUN

REGION: ALL

Application Number: APP0140354

Applicant: ED MDABE 3) ID NO. 8503040556081
Association: NOT AVAILABLE

Existing Licence Holder: NOT APPLICABLE **ID NO.** NOT APPLICABLE 5)

Type of application: NEW OPERATING LICENCE 7)

Vehicle Type: MINIBUS 9)

Region: ETHEKWENI AND ILEMBE 11)

2) Gazette Number: LGKZNG09-2022-JUN

4) **Applicant Address:** 58 SIZWE MDLALOSE RD NAZARETH ISLAND PINETOWN 3610

Existing Licence Holder Address: 6)

NOT APPLICABLE

Operating Licence Number: NOTAVAILABLE 8)

1 X 15 (SEATED) + 0 (STANDING) 10)

KZPRERC2867541 - SCHOLARS AND THEIR PERSONAL EFFECTS:

KZPRERC2867541 - SCHOLARS AND THEIR PERSONAL EFFECTS:
NO.58 SIZWE MDLALOSE ROAD TO ASHLEY PRIMARY SCHOOL
THE VEHICLE STARTS AT HOUSE NOSB SIZWE MDLALOSE ROAD THEN TURN RIGHT TO JOIN MKHIZE ROAD TO PICK-UP1 LEARNER AT HOUSE NO.99
MKHIZE ROAD, MAKE A U-TURN, PROCEED STRAIGHT TURN RIGHT, JOIN RUDOLF ROAD, PROCEED STRAIGHT AND TURN LEFT TO MBOVU ROAD,
PROCEED STRAIGHT AND LEFT TO JOIN QHAMUKA ROAD TO PICK-UP1 LEARNER AT HOUSE NO.10 QHAMUKA ROAD TAKE ANOTHER U-TURN AND
TURN RIGHT TO MBOVU ROAD, PROCEED STRAIGHT BACK TO JOIN RUDOLF ROAD, PROCEED AND TURN RIGHT TO SAUTER DRIVE AND TURN LEFT
TO JOIN BRYANT ROAD TO PICK-UP2 LEARNERS AT HOUSE NO.10 BRYANT ROAD, PROCEED STRAIGHT TO TURN LEFT AND JOIN HOTZENER ROAD TO
PICK-UP 1 LEARNER AT HOUSE NO.53 HOLZNER ROAD, PROCEED STRAIGHT TO PICK-UP1 LEANER AT HOUSE NO.51 HOLZNER ROAD, PROCEED
STRAIGHT AND TURN RGHT TO JOIN MARAINRIDGE DRIVE, PROCEED STRAIGHT AND TURN LEFT TO CAVERSHAM ROAD, PROCEED STRAIGHT AND
TURN LEFT TO NO.08 FIFTH AVENUE THEN DROP-OFF ALL THE LEARNERS AT ASHLEY PRIMARY SCHOOL.
PARK THE VEHICLE OUTSIDE THE SCHOOL PARKING LOT AND WAIT FOR THE SCHOOL DEPARTURE, I USE THE SAME ROUTE IN THE AFTERNOON TO
DROP-OFF.

This gazette is also available free online at www.gpwonline.co.za



LGKZNG09-2022-JUN

REGION: ALL

Application Number: APP0140364

Applicant: □ ZENITH CAR RENTAL (PTY)LTD ID NO. 2019/420358/07
Association: NOT AVAILABLE 3)

Existing Licence Holder:

BARLOWORLD SOUTH AFRICA(PTY)LTD 6) 5)

Vehicle Type: OTHER

12.1

11) Region: ETHEKWENI AND ILEMBE

Type of application: NORMAL TRANSFER

KZPRERC2778508 - CHARTER SERVICE

Existing Licence Holder Address: P O BOX 1606 DURBAN

2)

4)

Operating Licence Number: LGKZN0405000318 8)

Gazette Number: LGKZNG09-2022-JUN

1 X 4 (SEATED) + 0 (STANDING) 10)

Applicant Address: PO BOX 1606 DURBAN

4000

4000

FROM KING SHAKA AIRPORT TO PRE-ARRANGED PICK UP POINTS WITHIN THE REPUBLIC OF SOUTH AFRICA AND RETURN.



LGKZNG09-2022-JUN

REGION: ALL

Application Number: APP0140369

Applicant: □ ZENITH CAR RENTAL (PTY)LTD ID NO. 2019/420358/07
Association: NOT AVAILABLE 3)

Existing Licence Holder: \square BARLOWORLD SOUTH AFRICA(PTY)LTD ID NO. 1946/021661/07 5)

Type of application: NORMAL TRANSFER

Vehicle Type: OTHER

Region: ETHEKWENI AND ILEMBE 11)

Gazette Number: LGKZNG09-2022-JUN 2)

Applicant Address: PO BOX 1606 DURBAN 4)

4000

Existing Licence Holder Address: P O BOX 1606 DURBAN 6)

4000

Operating Licence Number: LGKZN1305000195 8)

1 X 4 (SEATED) + 0 (STANDING) 10)

12.1 KZPRERC2738867 - CHARTER SERVICE AND THEIR PERSONAL EFFECTS :

FROM KING SHAKA INTERNATIONAL AIRPORT TO PRE-ARRANGED PICK UP POINTS WITHIN KWA-ZULU NATAL AND FROM SUCH POINTS TO POINTS WITHIN THE REPUBLIC OF SOUTH AFRICA AND RETURN.



LGKZNG09-2022-JUN

REGION: ALL

Application Number: APP0140373

Applicant: □ ZENITH CAR RENTAL (PTY)LTD ID NO. 2019/420358/07
Association: NOT AVAILABLE 3)

Existing Licence Holder: \square BARLOWORLD SOUTH AFRICA(PTY)LTD ID NO. 1946/021661/07 5)

Type of application: NORMAL TRANSFER

Vehicle Type: MOTORCAR

Region: ETHEKWENI AND ILEMBE 11)

Gazette Number: LGKZNG09-2022-JUN 2)

Applicant Address: PO BOX 1606 DURBAN 4)

4000

Existing Licence Holder Address: P O BOX 1606 DURBAN 6)

4000

Operating Licence Number: LGKZN1305000192 8)

1 X 4 (SEATED) + 0 (STANDING) 10)

12.1 KZPRERC2738867 - CHARTER SERVICE AND THEIR PERSONAL EFFECTS :

FROM KING SHAKA INTERNATIONAL AIRPORT TO PRE-ARRANGED PICK UP POINTS WITHIN KWA-ZULU NATAL AND FROM SUCH POINTS TO POINTS WITHIN THE REPUBLIC OF SOUTH AFRICA AND RETURN.



LGKZNG09-2022-JUN

REGION: ALL

Applicant: □ ZENITH CAR RENTAL (PTY)LTD ID NO. 2019/420358/07
Association: NOT AVAILABLE 3)

Existing Licence Holder: \square BARLOWORLD SOUTH AFRICA(PTY)LTD ID NO. 1946/021661/07 5)

Type of application: NORMAL TRANSFER

Vehicle Type: OTHER

Region: ETHEKWENI AND ILEMBE 11)

Gazette Number: LGKZNG09-2022-JUN 2)

Applicant Address: PO BOX 1606 DURBAN 4) 4000

4000

Existing Licence Holder Address: P O BOX 1606 DURBAN

Operating Licence Number: LGKZN1505000066 8)

1 X 13 (SEATED) + 0 (STANDING) 10)

KZPRERC2720835 - FROM KING SHAKA AIRPORT TO PRE ARRANGED PICK UP POINT IN KWAZULU NATAL AND WITHIN THE REPUBLIC OF SOUTH AFRICA AND RETURN. 12.1

6)



LGKZNG09-2022-JUN

REGION: ALL

Applicant: □ ZENITH CAR RENTAL (PTY)LTD ID NO. 2019/420358/07
Association: NOT AVAILABLE 3)

Existing Licence Holder: \square BARLOWORLD SOUTH AFRICA(PTY)LTD ID NO. 1946/021661/07 5)

Type of application: NORMAL TRANSFER

Vehicle Type: OTHER

Region: ETHEKWENI AND ILEMBE 11)

Gazette Number: LGKZNG09-2022-JUN 2)

Applicant Address: PO BOX 1606 DURBAN 4) 4000

4000

6)

Existing Licence Holder Address: P O BOX 1606 DURBAN

 $\textbf{Operating Licence Number:} \ LGKZN1305000082$ 8)

1 X 13 (SEATED) + 0 (STANDING) 10)

KZPRERC2720835 - FROM KING SHAKA AIRPORT TO PRE ARRANGED PICK UP POINT IN KWAZULU NATAL AND WITHIN THE REPUBLIC OF SOUTH AFRICA AND RETURN. 12.1



LGKZNG09-2022-JUN

REGION: ALL

1)	Application	Number:	APP0140381
----	-------------	---------	------------

Applicant: ☐ ZENITH CAR RENTA (PTY)LTD ID NO. 2019/420358/07
Association: NOT AVAILABLE 3)

 $\textbf{Existing Licence Holder:} \ \square \ \ \text{BARLOWORLD SOUTH AFRICA(PTY)LTD}$ 5)

ID NO. 1946/021661/07

Type of application: NORMAL TRANSFER 7)

Vehicle Type: OTHER 9)

12.1

11)

Region: ETHEKWENI AND ILEMBE

KZPRERC2738867 - CHARTER SERVICE AND THEIR PERSONAL EFFECTS : FROM KING SHAKA INTERNATIONAL AIRPORT TO PRE-ARRANGED PICK UP POINTS WITHIN KWA-ZULU NATAL AND FROM SUCH POINTS TO POINTS WITHIN THE REPUBLIC OF SOUTH AFRICA AND RETURN.

6)

Gazette Number: LGKZNG09-2022-JUN 2)

Applicant Address: PO BOX 1606 DURBAN 4)

4000

Existing Licence Holder Address: P O BOX 1606 DURBAN

4000

Operating Licence Number: LGKZN1305000191 8)

1 X 10 (SEATED) + 0 (STANDING) 10)



LGKZNG09-2022-JUN

REGION: ALL

Application Number: APP0140386

Applicant: ☐ ZENITH CAR RENTAL PTY(LTD) ID NO. 2019/420358/07
Association: NOT AVAILABLE 3)

Existing Licence Holder:

BARLOWORLD SOUTH AFRICA(PTY)LTD 5)

CHARTER SERVICES AND THEIR PERSONAL EFFECTS:

Type of application: NORMAL TRANSFER

Vehicle Type: OTHER

12.1

11) Region: ETHEKWENI AND ILEMBE

Gazette Number: LGKZNG09-2022-JUN 2)

Applicant Address: PO BOX 1606 DURBAN 4) 4000

Existing Licence Holder Address: P O BOX 1606 DURBAN 6)

4000

 $\textbf{Operating Licence Number:} \ LGKZN1305000020$ 8)

1 X 4 (SEATED) + 0 (STANDING) 10)

FROM KING SHAKA AIRPORT TO PRE ARRANGED PICK UP WITHIN THE REPUBLIC OF SOUTH AFRICA AND RETURN.



LGKZNG09-2022-JUN

REGION: ALL

pplication Number: APP014038	38
------------------------------	----

Applicant: □ ZENITH CAR RENTAL (PTY)LTD ID NO. 2019/420358/07
Association: NOT AVAILABLE 3)

Existing Licence Holder: $\hfill \square$ BARLOWORLD SOUTH AFRICA(PTY)LTD ID NO. 1946/021661/07 5)

Type of application: NORMAL TRANSFER

Vehicle Type: OTHER

Region: ETHEKWENI AND ILEMBE 11)

Gazette Number: LGKZNG09-2022-JUN 2)

Applicant Address: PO BOX 1606 DURBAN 4) 4000

Existing Licence Holder Address: P O BOX 1606 DURBAN 6)

4000

 $\textbf{Operating Licence Number:} \ LGKZN1305000306$ 8)

1 X 7 (SEATED) + 0 (STANDING) 10)

KZPRERC2734408 - CHARTER SERVICE AND THEIR PERSONAL EFFECTS FROM KING SHAKA INTERNATIONAL AIRPORT TO PRE-ARRANGED COLLECTION POINTS WITHIN THE PROVINCE OF KWA-ZULU NATAL. 12.1



LGKZNG09-2022-JUN

REGION: ALL

1	Application	Number:	APP0140390
---	-------------	---------	------------

Applicant: □ ZENITH CAR RENTAL (PTY)LTD ID NO. 2019/420358/07
Association: NOT AVAILABLE 3)

Existing Licence Holder: \square BARLOWORLD SOUTH AFRICA(PTY)LTD ID NO. 1946/021661/07 5)

Type of application: NORMAL TRANSFER

Vehicle Type: OTHER

Region: ETHEKWENI AND ILEMBE 11)

Gazette Number: LGKZNG09-2022-JUN 2)

Applicant Address: PO BOX 1606 DURBAN 4)

4000

6)

Existing Licence Holder Address: P O BOX 1606 DURBAN

4000

 $\textbf{Operating Licence Number:} \ LGKZN1305000305$ 8)

1 X 7 (SEATED) + 0 (STANDING) 10)

KZPRERC2734408 - CHARTER SERVICE AND THEIR PERSONAL EFFECTS FROM KING SHAKA INTERNATIONAL AIRPORT TO PRE-ARRANGED COLLECTION POINTS WITHIN THE PROVINCE OF KWA-ZULU NATAL. 12.1



LGKZNG09-2022-JUN

REGION: ALL

1	Application	Number:	APP0140392
---	-------------	---------	------------

Applicant: □ ZENITH CAR RENTAL (PTY)LTD ID NO. 2019/420358/07
Association: NOT AVAILABLE 3)

Existing Licence Holder: $\hfill \square$ BARLOWORLD SOUTH AFRICA(PTY)LTD ID NO. 1946/021661/07 5)

Type of application: NORMAL TRANSFER

Vehicle Type: OTHER

12.1

Region: ETHEKWENI AND ILEMBE 11)

Gazette Number: LGKZNG09-2022-JUN 2)

Applicant Address: PO BOX 1606 DURBAN 4) 4000

6)

Existing Licence Holder Address: P O BOX 1606 DURBAN

4000

 $\textbf{Operating Licence Number:} \ \mathsf{LGKZN1305000253}$ 8)

1 X 4 (SEATED) + 0 (STANDING) 10)

2000KZN1000NB589719 - CHARTER SERVICE AND THEIR PERSONAL: EFFECTS FROM KING SHAKA AIRPORT TO PRE-ARRANGED PICK UP POINTS WITHIN THE REPUBLIC OF SOUTH AFRICA AND RETURN.



LGKZNG09-2022-JUN

REGION: ALL

Application Number: APP0140398

Applicant: □ ZENITH CAR RENTAL (PTY)LTD ID NO. 2019/420358/07
Association: NOT AVAILABLE 3)

Existing Licence Holder: $\ \square$ BARLOWORLD SOUTH AFRICA(PTY)LTD ID NO. 1946/021661/07 5) 6)

Type of application: NORMAL TRANSFER

Vehicle Type: OTHER

Region: ETHEKWENI AND ILEMBE 11)

Gazette Number: LGKZNG09-2022-JUN 2)

Applicant Address: PO BOX 1606 DURBAN 4)

4000

4000

Existing Licence Holder Address: P O BOX 1606 DURBAN

Operating Licence Number: LGKZN1305000189 8)

1 X 7 (SEATED) + 0 (STANDING) 10)

12.1 KZPRERC2738867 - CHARTER SERVICE AND THEIR PERSONAL EFFECTS :

> FROM KING SHAKA INTERNATIONAL AIRPORT TO PRE-ARRANGED PICK UP POINTS WITHIN KWA-ZULU NATAL AND FROM SUCH POINTS TO POINTS WITHIN THE REPUBLIC OF SOUTH AFRICA AND RETURN.



LGKZNG09-2022-JUN

REGION: ALL

Applicant: □ ZENITH CAR RENTAL PTY(LTD) ID NO. 2019/420358/07
Association: NOT AVAILABLE 3)

Existing Licence Holder:

BARLOWORLD SOUTH AFRICA(PTY)LTD 5)

Type of application: NORMAL TRANSFER

Vehicle Type: OTHER

12.1

11) Region: ETHEKWENI AND ILEMBE

CHARTER AND THEIR PERSONAL EFFECTS:

Gazette Number: LGKZNG09-2022-JUN 2)

Applicant Address: PO BOX 1606 DURBAN 4) 4000

Existing Licence Holder Address: P O BOX 1606 DURBAN 6)

4000

 $\textbf{Operating Licence Number:} \ LGKZN1305000243$ 8)

1 X 10 (SEATED) + 0 (STANDING) 10)



LGKZNG09-2022-JUN

REGION: ALL

Applicant: □ ZENITH CAR RENTAL (PTY)LTD ID NO. 2019/420358/07
Association: NOT AVAILABLE 3)

Existing Licence Holder:

BARLOWORLD SOUTH AFRICA(PTY)LTD 5)

Type of application: NORMAL TRANSFER

Vehicle Type: OTHER

12.1

11) Region: ETHEKWENI AND ILEMBE

Gazette Number: LGKZNG09-2022-JUN 2)

Applicant Address: PO BOX 1606 DURBAN 4) 4000

Existing Licence Holder Address: P O BOX 1606 DURBAN 6)

4000

 $\textbf{Operating Licence Number:} \ LGKZN1305000254$ 8)

1 X 7 (SEATED) + 0 (STANDING) 10)

KZPRERC2733477 - CHARTER SERVICE AND THEIR PERSONAL EFFECTS. FROM KING SHAKA INTERNATIONAL AIRPORT TO PRE-ARRANGED COLLECTION POINTS WITHIN THE PROVINCE OF KWAZULU NATAL.



LGKZNG09-2022-JUN

REGION: ALL

Applicant: □ ZENITH CAR RENTAL (PTY)LTD ID NO. 2019/420358/07
Association: NOT AVAILABLE 3)

Existing Licence Holder:

BARLOWORLD SOUTH AFRICA(PTY)LTD 5)

Vehicle Type: OTHER

12.1

Type of application: NORMAL TRANSFER

11) Region: ETHEKWENI AND ILEMBE KZPRERC2778508 - CHARTER SERVICE

Gazette Number: LGKZNG09-2022-JUN 2)

Applicant Address: PO BOX 1606 DURBAN 4) 4000

Existing Licence Holder Address: P O BOX 1606 DURBAN 6)

4000

 $\textbf{Operating Licence Number:} \ LGKZN1305000272$ 8)

1 X 6 (SEATED) + 0 (STANDING) 10)

FROM KING SHAKA AIRPORT TO PRE-ARRANGED PICK UP POINTS WITHIN THE REPUBLIC OF SOUTH AFRICA AND RETURN.



LGKZNG09-2022-JUN

REGION: ALL

1	Application	Number:	APP0140404
---	-------------	---------	------------

Applicant: □ ZENITH CAR RENTAL (PTY)LTD ID NO. 2019/420358/07
Association: NOT AVAILABLE 3)

Existing Licence Holder: $\hfill \square$ BARLOWORLD SOUTH AFRICA(PTY)LTD ID NO. 1946/021661/07 5)

Type of application: NORMAL TRANSFER

Vehicle Type: OTHER

Region: ETHEKWENI AND ILEMBE 11)

Gazette Number: LGKZNG09-2022-JUN 2)

Applicant Address: PO BOX 1606 DURBAN 4) 4000

Existing Licence Holder Address: P O BOX 1606 DURBAN

4000

 $\textbf{Operating Licence Number:} \ LGKZN1305000255$ 8)

1 X 3 (SEATED) + 0 (STANDING) 10)

KZPRERC2734408 - CHARTER SERVICE AND THEIR PERSONAL EFFECTS FROM KING SHAKA INTERNATIONAL AIRPORT TO PRE-ARRANGED COLLECTION POINTS WITHIN THE PROVINCE OF KWA-ZULU NATAL. 12.1

6)



LGKZNG09-2022-JUN

REGION: ALL

Application Number: APP0140425

Applicant: □ ZENITH CAR RENTAL (PTY)LTD ID NO. 2019/420358/07
Association: NOT AVAILABLE 3)

Existing Licence Holder: \square BARLOWORLD SOUTH AFRICA(PTY)LTD ID NO. 1946/021661/07 5)

Type of application: NORMAL TRANSFER

Vehicle Type: OTHER

Region: ETHEKWENI AND ILEMBE 11)

Gazette Number: LGKZNG09-2022-JUN 2)

Applicant Address: PO BOX 1606 DURBAN 4) 4000

Existing Licence Holder Address: P O BOX 1606 DURBAN 6)

4000

Operating Licence Number: LGKZN1305000256 8)

1 X 4 (SEATED) + 0 (STANDING) 10)

12.1 KZPRERC2738867 - CHARTER SERVICE AND THEIR PERSONAL EFFECTS :

FROM KING SHAKA INTERNATIONAL AIRPORT TO PRE-ARRANGED PICK UP POINTS WITHIN KWA-ZULU NATAL AND FROM SUCH POINTS TO POINTS WITHIN THE REPUBLIC OF SOUTH AFRICA AND RETURN.



LGKZNG09-2022-JUN

REGION: ALL

1)	Application	Number:	APP0140437
----	-------------	---------	------------

Applicant: □ ZENITH CAR RENTAL (PTY)LTD ID NO. 2019/420358/07
Association: NOT AVAILABLE 3)

Existing Licence Holder:

BARLOWORLD SOUTH AFRICA(PTY)LTD 5)

Type of application: NORMAL TRANSFER

Vehicle Type: OTHER

12.1

11) Region: ETHEKWENI AND ILEMBE

KZPRERC2778508 - CHARTER SERVICE

8)

Gazette Number: LGKZNG09-2022-JUN 2)

Applicant Address: PO BOX 1606 DURBAN 4) 4000

4000

6)

Existing Licence Holder Address: P O BOX 1606 DURBAN

 $\textbf{Operating Licence Number:} \ LGKZN1305000250$

1 X 4 (SEATED) + 0 (STANDING) 10)

FROM KING SHAKA AIRPORT TO PRE-ARRANGED PICK UP POINTS WITHIN THE REPUBLIC OF SOUTH AFRICA AND RETURN.



LGKZNG09-2022-JUN

REGION: ALL

1)	Application	Number:	APP0140443
----	-------------	---------	------------

Applicant: □ ZENITH CAR RENTAL (PTY)LTD ID NO. 2019/420358/07
Association: NOT AVAILABLE 3)

Existing Licence Holder:

BARLOWORLD SOUTH AFRICA(PTY)LTD 5)

Type of application: NORMAL TRANSFER

Vehicle Type: OTHER

12.1

11) Region: ETHEKWENI AND ILEMBE

Applicant Address: PO BOX 1606 DURBAN 4) 4000

2)

Existing Licence Holder Address: P O BOX 1606 DURBAN 6)

4000

 $\textbf{Operating Licence Number:} \ \mathsf{LGKZN1305000239}$ 8)

Gazette Number: LGKZNG09-2022-JUN

1 X 10 (SEATED) + 0 (STANDING) 10)

KZPRERC2733477 - CHARTER SERVICE AND THEIR PERSONAL EFFECTS. FROM KING SHAKA INTERNATIONAL AIRPORT TO PRE-ARRANGED COLLECTION POINTS WITHIN THE PROVINCE OF KWAZULU NATAL.

This gazette is also available free online at www.gpwonline.co.za



LGKZNG09-2022-JUN

REGION: ALL

Application Number: APP0140444

Applicant: □ ZENITH CAR RENTAL (PTY)LTD ID NO. 2019/420358/07
Association: NOT AVAILABLE 3)

Existing Licence Holder: \square BARLOWORLD SOUTH AFRICA(PTY)LTD ID NO. 1946/021661/07 5)

Type of application: NORMAL TRANSFER

Vehicle Type: OTHER

Region: ETHEKWENI AND ILEMBE 11)

Gazette Number: LGKZNG09-2022-JUN 2)

Applicant Address: PO BOX 1606 DURBAN 4)

4000

Existing Licence Holder Address: P O BOX 1606 DURBAN 6)

4000

Operating Licence Number: LGKZN1305000193 8)

1 X 4 (SEATED) + 0 (STANDING) 10)

12.1 KZPRERC2738867 - CHARTER SERVICE AND THEIR PERSONAL EFFECTS :

> FROM KING SHAKA INTERNATIONAL AIRPORT TO PRE-ARRANGED PICK UP POINTS WITHIN KWA-ZULU NATAL AND FROM SUCH POINTS TO POINTS WITHIN THE REPUBLIC OF SOUTH AFRICA AND RETURN.



LGKZNG09-2022-JUN

REGION: ALL

Application Number: APP0140450

Applicant: AS SITHOLE 3) ID NO. 6907285341087 Association: NOT AVAILABLE 2) Gazette Number: LGKZNG09-2022-JUN

4) **Applicant Address:** P.O. BOX 5499 QUEENSBURGH, DURBAN KWA ZULU NATAL

Existing Licence Holder Address: NOT APPLICABLE 6)

Type of application: NEW OPERATING LICENCE 7)

Existing Licence Holder: NOT APPLICABLE **ID NO.** NOT APPLICABLE

Vehicle Type: MINIBUS 9)

5)

Operating Licence Number: NOTAVAILABLE 8)

1 X 15 (SEATED) + 0 (STANDING) 10)

Region: UMGUNGUNDLOVU 11)

KZPRERC2868668 - SCHOLARS AND THEIR PERSONAL EFFECTS:
HLOKOZI LOCATION TO IXOPO PRIMARY SCHOOL
DRIVING FROM HOME HLOKOZI LOCATION AT5:30AM IN THE MORNING AND TAKE A TAXI TO PICK UP SCHOOL CHILDREN AT HLOKOZI MISSION AT
6:00AM TURN RIGHT TO P73 PROCEED ALONG THE ROAD UNTIL HLOKOZI CLINIC AT6:05AM PICKING SCHOOL CHILDREN, PROCEED STRAIGHT UNTIL
KWAMANXASANE STOP AT6:08 PICKING SCHOOL CHILDREN THEN PROCEED ALONG THE SAME ROAD UNTIL KWATHWALA AT6:15 PICKING SCHOOL
CHILDREN PROCEED ALONG THIS ROAD UNTIL KWAMAYIBUYE STORE AT6:20 PICKING CHILDREN THEN PROCEED STRAIGHT UNTIL KWAMUHLE STOP
AT 6:25 PICKING CHILDREN THEN PROCEED STRAIGHT ALONG THIS ROAD UNTIL YOU REACH 60:12 TURN LEFT AND PROCEED STRAIGHT ALONG,
PASS HIGHFLATS SHOPPING CENTRE PROCEEDE STRAIGHT UNTIL YOU REACH 10:10 TURN OFF TO IXOPO MAIN STREET PROCEEDE STRAIGHT AND PASS
IXOPO TAXI RANK AND DROP CHILDREN AT IXOPO PRIMARY SCHOOL AT:30 AM.
THEN WAIT FOR CHILDREN, THEN AT14:30 PM, PICK THEM UP AT THE GATE FROM IXOPO PRIMARY SCHOOL AND RETURN THE SAME ROUTE
BACKWARDS THEN REACH DESTINATION AT16:30PM.



LGKZNG09-2022-JUN

REGION: ALL

Applicant: □ ZENITH CAR RENTAL (PTY)LTD ID NO. 2019/420358/07
Association: NOT AVAILABLE 3)

Existing Licence Holder: $\hfill \square$ BARLOWORLD SOUTH AFRICA(PTY)LTD ID NO. 1946/021661/07 5)

Type of application: NORMAL TRANSFER

Vehicle Type: OTHER

Region: ETHEKWENI AND ILEMBE 11)

Gazette Number: LGKZNG09-2022-JUN 2)

Applicant Address: PO BOX 1606 DURBAN 4) 4000

4000

6)

Existing Licence Holder Address: P O BOX 1606 DURBAN

Operating Licence Number: LGKZN1305000307 8)

1 X 4 (SEATED) + 0 (STANDING) 10)

KZPRERC2734408 - CHARTER SERVICE AND THEIR PERSONAL EFFECTS FROM KING SHAKA INTERNATIONAL AIRPORT TO PRE-ARRANGED COLLECTION POINTS WITHIN THE PROVINCE OF KWA-ZULU NATAL. 12.1



LGKZNG09-2022-JUN

REGION: ALL

 Application Number: APP01

Applicant: □ ZENITH CAR RENTAL (PTY)LTD ID NO. 2019/420358/07
Association: NOT AVAILABLE 3)

Existing Licence Holder: $\hfill \square$ BARLOWORLD SOUTH AFRICA(PTY)LTD ID NO. 1946/021661/07 5)

Type of application: NORMAL TRANSFER

Vehicle Type: OTHER

Region: ETHEKWENI AND ILEMBE 11)

Gazette Number: LGKZNG09-2022-JUN 2)

Applicant Address: PO BOX 1606 DURBAN 4) 4000

Existing Licence Holder Address: P O BOX 1606 DURBAN 6)

4000

Operating Licence Number: LGKZN1305000221 8)

1 X 4 (SEATED) + 0 (STANDING) 10)

KZPRERC2734408 - CHARTER SERVICE AND THEIR PERSONAL EFFECTS FROM KING SHAKA INTERNATIONAL AIRPORT TO PRE-ARRANGED COLLECTION POINTS WITHIN THE PROVINCE OF KWA-ZULU NATAL. 12.1



LGKZNG09-2022-JUN

REGION: ALL

Application Number: APP0140468

Applicant: □ ZENITH CAR RENTAL (PTY)LTD ID NO. 2019/420358/07
Association: NOT AVAILABLE 3)

Existing Licence Holder: \square BARLOWORLD SOUTH AFRICA(PTY)LTD ID NO. 1946/021661/07 5)

Type of application: NORMAL TRANSFER

Vehicle Type: OTHER

Region: ETHEKWENI AND ILEMBE 11)

Gazette Number: LGKZNG09-2022-JUN 2)

Applicant Address: PO BOX 1606 DURBAN 4) 4000

4000

Existing Licence Holder Address: P O BOX 1606 DURBAN

Operating Licence Number: LGKZN1305000024 8)

1 X 4 (SEATED) + 0 (STANDING) 10)

CHARTER SERVICE AND THEIR PERSONAL EFFECTS :FROM KING SHAKA AIRPORT TO PRE-ARRANGE PICK UP POINTS WITHIN THE REPUBLIC OF SOUTH AFRICA AND RETURN 12.1

6)



LGKZNG09-2022-JUN

REGION: ALL

1	Application	Number:	APP0140471
---	-------------	---------	------------

Applicant: □ ZENITH CAR RENTAL (PTY)LTD ID NO. 2019/420358/07
Association: NOT AVAILABLE 3)

Existing Licence Holder: \square BARLOWORLD SOUTH AFRICA(PTY)LTD ID NO. 1946/021661/07 5)

Type of application: NORMAL TRANSFER

Vehicle Type: OTHER

11) Region: ETHEKWENI AND ILEMBE

Gazette Number: LGKZNG09-2022-JUN 2)

Applicant Address: PO BOX 1606 DURBAN 4) 4000

4000

Existing Licence Holder Address: P O BOX 1606 DURBAN

 $\textbf{Operating Licence Number:} \ LGKZN1305000022$ 8)

1 X 4 (SEATED) + 0 (STANDING) 10)

CHARTER SERVICE AND THEIR PERSONAL EFFECTS :FROM KING SHAKA AIRPORT TO PRE-ARRANGE PICK UP POINTS WITHIN THE REPUBLIC OF SOUTH AFRICA AND RETURN 12.1

6)

2)



GAZETTE

LGKZNG09-2022-JUN

REGION: ALL

Applicant: □ ZENITH CAR RENTAL (PTY)LTD ID NO. 2019/420358/07
Association: NOT AVAILABLE 3)

Existing Licence Holder:

BARLOWORLD SOUTH AFRICA(PTY)LTD 5)

Type of application: NORMAL TRANSFER

Vehicle Type: OTHER

12.1

11) Region: ETHEKWENI AND ILEMBE

4)

Applicant Address: PO BOX 1606 DURBAN 4000

Existing Licence Holder Address: P O BOX 1606 DURBAN 6)

4000

 $\textbf{Operating Licence Number:} \ \mathsf{LGKZN1305000273}$ 8)

Gazette Number: LGKZNG09-2022-JUN

1 X 6 (SEATED) + 0 (STANDING) 10)

KZPRERC2778508 - CHARTER SERVICE FROM KING SHAKA AIRPORT TO PRE-ARRANGED PICK UP POINTS WITHIN THE REPUBLIC OF SOUTH AFRICA AND RETURN.



LGKZNG09-2022-JUN

REGION: ALL

Application Number: APP0140483

Applicant: □ ZENITH CAR RENTAL (PTY)LTD ID NO. 2019/420358/07
Association: NOT AVAILABLE 3)

Existing Licence Holder: $\hfill\Box$ ZENITH CAR RENTAL (PTY)LTD ID NO. 1946/021661/07 5)

Type of application: NORMAL TRANSFER

Vehicle Type: OTHER

11) Region: ETHEKWENI AND ILEMBE

12.1

KZPRERC2778508 - CHARTER SERVICE

FROM KING SHAKA AIRPORT TO PRE-ARRANGED PICK UP POINTS WITHIN THE REPUBLIC OF SOUTH AFRICA AND RETURN.

Gazette Number: LGKZNG09-2022-JUN 2)

Applicant Address: PO BOX 1606 DURBAN 4) 4000

4000

Existing Licence Holder Address: P O BOX 1606 DURBAN 6)

Operating Licence Number: LGKZN1505000229 8)



LGKZNG09-2022-JUN

REGION: ALL

1) Application	Number:	APP0140495
----------------	---------	------------

Applicant: □ ZENITH CAR RENTAL (PTY)LTD ID NO. 2019/420358/07
Association: NOT AVAILABLE 3)

Existing Licence Holder: $\hfill \square$ BARLOWORLD SOUTH AFRICA(PTY)LTD ID NO. 1946/021661/07 5)

Type of application: NORMAL TRANSFER

Vehicle Type: OTHER

Region: ETHEKWENI AND ILEMBE 11)

Gazette Number: LGKZNG09-2022-JUN 2)

Applicant Address: PO BOX 1606 DURBAN 4) 4000

4000

6)

Existing Licence Holder Address: P O BOX 1606 DURBAN

Operating Licence Number: LGKZN1305000216 8)

1 X 4 (SEATED) + 0 (STANDING) 10)

KZPRERC2734408 - CHARTER SERVICE AND THEIR PERSONAL EFFECTS FROM KING SHAKA INTERNATIONAL AIRPORT TO PRE-ARRANGED COLLECTION POINTS WITHIN THE PROVINCE OF KWA-ZULU NATAL. 12.1



LGKZNG09-2022-JUN

REGION: ALL

1) Application	Number: APP01	40498
---	---------------	---------------	-------

Applicant: □ ZENITH CAR RENTAL (PTY)LTD ID NO. 2019/420358/07
Association: NOT AVAILABLE 3)

Existing Licence Holder: $\hfill \square$ BARLOWORLD SOUTH AFRICA(PTY)LTD ID NO. 1946/021661/07 5)

Type of application: NORMAL TRANSFER

Vehicle Type: OTHER

Region: ETHEKWENI AND ILEMBE 11)

Gazette Number: LGKZNG09-2022-JUN 2)

Applicant Address: PO BOX 1606 DURBAN 4) 4000

6)

Existing Licence Holder Address: P O BOX 1606 DURBAN 4000

 $\textbf{Operating Licence Number:} \ \mathsf{LGKZN1305000303}$ 8)

1 X 4 (SEATED) + 0 (STANDING) 10)

KZPRERC2734408 - CHARTER SERVICE AND THEIR PERSONAL EFFECTS FROM KING SHAKA INTERNATIONAL AIRPORT TO PRE-ARRANGED COLLECTION POINTS WITHIN THE PROVINCE OF KWA-ZULU NATAL. 12.1



LGKZNG09-2022-JUN

REGION: ALL

Applicant: □ ZENITH CAR RENTAL (PTY)LTD ID NO. 2019/420358/07
Association: NOT AVAILABLE 3)

Existing Licence Holder: \square BARLOWORLD SOUTH AFRICA(PTY)LTD ID NO. 1946/021661/07 5)

Type of application: NORMAL TRANSFER

Vehicle Type: OTHER

11) Region: ETHEKWENI AND ILEMBE

Gazette Number: LGKZNG09-2022-JUN 2)

Applicant Address: PO BOX 1606 DURBAN 4) 4000

Existing Licence Holder Address: P O BOX 1606 DURBAN

4000 Operating Licence Number: LGKZN1305000021

8)

1 X 7 (SEATED) + 0 (STANDING) 10)

CHARTER SERVICE AND THEIR PERSONAL EFFECTS :FROM KING SHAKA AIRPORT TO PRE-ARRANGE PICK UP POINTS WITHIN THE REPUBLIC OF SOUTH AFRICA AND RETURN 12.1

6)



LGKZNG09-2022-JUN

REGION: ALL

Gazette Number: LGKZNG09-2022-JUN

Application Number: APP0140509

Applicant: MH MTHALANE

3)

ID NO. 6912285464087
Association: WILLOWFONTEIN TAXI ASSOCIATION

Existing Licence Holder: CT NGWENYA 5)

ID NO. 7612315748082

Existing Licence Holder Address: 6)

26 GILBERT ROAD BISLEY

Applicant Address:

1045 MKANGALA AREA SWEETWATERS **PIETERMARITZBURG**

PIETERMARITZBURG 3201

3201

2)

4)

Operating Licence Number: LGKZN0403001936 Type of application: RENEWAL AND DECEASED TRANSFER 7) 8)

Vehicle Type: MINIBUS 1 X 15 (SEATED) + 0 (STANDING) 9) 10)

Region: UMGUNGUNDLOVU 11)

22068T22068T00137067 - WILLOWFONTEIN TO SLATTER STREET - PMB 12.1

KWANDI OVU

FROM (ORIGIN): WILLOWFONTEIN TAXI TERMINUS-WILLOWFONTEIN/Z356 (KPE0061)

TO (DESTINATION): SLATTER STREET TAXI TERMINAL (KP@023)
ROUTE: WILLOWFONTEIN,N48,UNNAMED ROAD,UNNAMED ROADN48, WILLOWFONTEIN, F.J.SITHOLE. SUTHERLAND MOSES MABHIDA (EDENDALE),

LANGALIBALELE, RETIEF, PIETERMARITZ SLATTER.

FROM (ORIGIN): SLATTER STREET TAXI TERMINAL (KPC)023)

FROM (ORIGIN): SLATIER STREET TAXT TERMINAL (KPW023)
TO (DESTINATION): WILLOWFONTEIN TAXT TERMINUS-WILLOWFONTEIN/Z356 (KPE0061)
ROUTE: PIETERITZ, PINE, MOSES MABHIDA (EDENDALE, SUTHERLANS, F.J.SITHOLE, WILLWOFONTEIN.

ALTERNATIVE ROUTING: OUTBOUND A: PIETERMARITZ, WEST STREET BUS/TAXI STATION, WEST, JABU NDLOVU (LOOP)MOSES MABHIDA (EDENDALE), SUTHERLAND, F.J.SITHOLE, WILLOWFONTEIN

B:PIETERMARIZ, WEST STREET BUS/TAXI STATION, WEST BURGER, MOSES MABHIDA (EDENDALE SUTHERLAND, F.J.SITHOLE WILLOWFONTEIN C: PIETERMARIZ, WEST STREET BUS/TAXI STATION, WEST PRINCE ALFRED, CAMPSDRIFT, MOSES MABHIDA (EDENDALE) SUTHERLAND, F.J.SITHOLE WILLOWFONTEIN RESTRICTIONS:

ALONG WILLOWFONTEIN ROAD AND F.J. SITHOLE ROAD (FROM N10 TO SUNDERLAND ROAD), ONLY OFF-LOADING OF PASSENGERS IS PERMITTED. THE LOADING OF PASSENGERS ALONG THIS SECTION OF THE ROUTE IS NOT PERMITTED. SPECIAL CONDITIONS: DISPUTES AGAINST WILLOWFONTEIN TAXI ASSOCIATION:NONE.

22068T22068T00137068 - WILLOWFONTEIN TO SLATTER STREET - PME

PHUPHA

FROM (ORIGIN): WILLOWFONTEIN TAXI TERMINUS - WILLOWFONTEIN/ Z356 (KPE0061)
TO: (DESTINATION): SLATTER STREET TAXI TERMINAL (KP@023) ROUTE: WILLOWFONTEIN, Z211 RETURN Z211, WILLOWFONTEIN, F.J.SITHOLE, SUTHERLAND, MOSES MABHIDA (EDENDALE), LANGALIBALELE (LONGMAKERT), RETIEF, PIETERMARITZ, SLATTER.

OUTBOUND:

FROM (ORIGIN): SLATTER STREET TAXI TERMINAL (KPC0023)
TO (DESTINATION): WILLOWFONTEIN TAXI RANK TERMINUS - WILLOWFONTEIN/Z356 (KPE0061) ROUTE: PIETERMARITZ, PINE, MOSES MABHIDA (EDENDALE), SUTHERLAND, F.J. SITHOLE, WILLOWFONTEIN.

ALTERNATIVE ROUTING:

A: PIETERMARITZ, WEST STREET BUS/TAXI STATION, WEST, JABU NDLOVU (LOOP), MOSES MABHIDA (EDENDALE), SUTHERLAND, F.J.SITHOLE,

WILLOWFONTEIN

WILLOWFUNITEIN.
B: PIETERMARITZ, WEST STREET BUS/TAXI STATION, WEST, BURGER, MOSES MABHIDA (EDENDALE), SUTHERLAND, F.J.SITHOLE, WILLOWFONTEIN.
C: PIETERMARITZ, WEST STREET BUS/TAXI STATION, WEST, PRINCE ALFRED, CAMPDRIFTT, MOSES MABHIDA (EDENDALE) SUTHERLAND F.J.SITHOLE, WILLOWFONTEIN.

F.J.SITHOLE, WILLDOWN GRITLING.
RESTRICTIONS:
ALONG WILLOWFONTEIN ROAD AND F.J.SITHOLE AND F.J.SITHOLE ROAD (FROM NO TO SUTHERLAND ROAD), ONLY OFF-LOADING OF PASSENGERS
ALONG WILLOWFONTEIN ROAD AND F.J.SITHOLE AND F.J.SITHOLE ROAD (FROM NO TO SUTHERLAND ROAD), ONLY OFF-LOADING OF PASSENGERS
ALONG WILLOWFONTEIN ROAD AND F.J.SITHOLE AND F.J.SITHOLE ROAD (FROM NO TO SUTHERLAND ROAD), ONLY OFF-LOADING OF PASSENGERS

IS PERMITTED. THE LOADING OF PASSENGERS ALONG THIS SECTION OF THE ROUTE IS NOT PERMITTED.

TOMU

22068T22068T00137069 - WILLOWFONTEIN TO SLATTER STREET - PMB

INBOUND.
FROM (ORIGIN): WILLOWFONTEIN TAXI TERMINUS - WILLOWFONTEINIZ356 (KPE0061)
TO (DESTINATION): SLATTER STREET TAXI TERMINAL (KP@023) ROUTE: Z356, Z371, Z381, V359, Z356, WILLOWFONTEIN, F.J.SITHOLE, SUTHERLAND, MOSES MABHIDA (EDENDALE), LANGALIBALELE (LONGMARKET), RETIEF, PIETERMARITZ, SLATTER

OUTBOUND:

FROM (ORIGIN): SLATTER STREET TAXI TERMINAL (KPC0023)
TO (DESTINATION): WILLOWFONTEIN TAXI TERMINUS - WILLOWFONTEIN/Z356 (KPE0061) ROUTE: PIETERMARITZ, PINE, MOSESE MABHIDA (EDENDALE), SUNDRILAND, F.J.SITHOLE WILLOWFONTEIN

WILLOWFONTEIN

WILLOW-ONTEIN
B: PIETERAMRITZ, WEST STREET BUS/ TAXI STATION, WEST BURGER, MOSES MABHIDA (EDENDALE), SUTHERLAND, F.J.SITHOLE, WILLOWFONTEIN
C: PIETERMARITZ, WEST STREET BUS/ TAXI STATION, WEST, PRINCE ALFRED, CAMPDRIFT, MOSES MABHIDA (EDENDALE)SUTHERLAND, F.J.SITHOLE,
WILLOWFONTEIN
RESTRICTIONS: ALONG WILLOWFONTEIN ROAD AND F.J.SITHOLE ROAD (FROM NIO TO SUNTHERLAND ROAD) ONLY OFF-LOADING OF PASSENGERS
IS PERMITTED. THE LOADING OF PASSENGERS ALONG THIS SECTION OF THE ROUTE IS NOT PERMITTED.



GAZETTE LGKZNG09-2022-JUN

REGION: ALL

12.4 22068T22068T00137070 - WILLOWFONTEIN TO SLATTER STREET - PMB

INBOUND.

WILLOWFONTEIN TAXI TERMINUS / Z356 (KPE0061) TO SLATTER STREET.
FROM WILLOWFONTEIN TAXI TERMINUS N48, Z255,Z248, WILLOWFONTEIN, F.J.SITHOLE, SUNDERLAND, MOSES MABHIDA (EDENDALE), LANGALIBALELE (LONGMARKET, RETIEF, PIETERMARITZ, SLATTER STREET.

FROM SLATTER STREET TAXI TERMINAL (KPC0023)ROUTE: PIETERMARITZ, PINE, MOSES MABHIDA (EDENDALE) SUTHERLAND, F.J.SITHOLE, WILLOWFONTEIN TAXI TERMINUS.

ALTERNATIVE ROUTING.

OUTBOUND

A. PIETERMARITZ, WEST STREET BUS/TAXI STATION, WEST, JABU NDLOVU, WEST, JABU NDLOVU(LOOP), MOSES MABHIDA (EDENDALE) SUNDERLAND F.J.SITHOLE, WILLOWFONTEIN, Z248, Z272, Z255, N48, WILLOWFONTEIN B. PIETERMARITZ, WEST STREET BUS / TAXI STATION, WEST BURGER, MOSES MABHIDA (EDENDALE, SUTHERLAND, F.J. SITHOLE, WILLOWFONTEIN, Z248, Z272, Z255, N48, WILLOWFONTEIN, Z248, Z272, Z255, N48, WILLOWFONTEIN, C. PIETERMARITZ, WEST STREET BUS/TAXI STATION, WEST, PRINCE ALFRED, CAMPSDRIFT, MOSES MABHIDA (EDENDALE)SUTHERLAND, F.J. SITHOLE, WILLOWFONTEIN, Z248, Z275, N49, WILLOWFONTEIN, Z2748, Z275, N49, WILLOWFONTEIN, Z2748, Z275, N49, WILLOWFONTEIN, Z2748, Z275, N49, WILLOWFONTEIN, Z2748, Z275, Z275,

WILLOWFONTEIN.

RESTRICTIONS:

ALONG WILLOWFONTEIN ROAD AND F.J. SITHOLE ROAD (FROM10H00 ON SUTHERLAND ROAD) ONLY OFF-LOADING OF PASSENGERS IS PERMITTED. THE LOADING OF PASSENGERS ALONG THIS SECTION OF THE ROUTE IS NOT PERMITTED. SPECIAL CONDITIONS: DISPUTES AGAINST WILLOWFONTEIN TAXI ASSOCIATION.

12.5 22068T22068T00137066 - WILLOWFONTEIN TO SLATTER STREET - PMB

KHUZWAYO

FROM WILLOWFONTEIN TAXI TERMINUS / Z356 (KPE0061) TO SLATTER STREET TAXI TERMINAL(KP00023).

FROM WILLOWFONTEIN, Z248, Z290 RETURN Z290, Z248, WILLOWFONTEIN F.J. SITHOLE, SUTHERLAND, MOSES MABHIDA (EDENDALE) LANGALIBALELE (LONGMARKET) RETIEF, PIETERMARITZ, SLATTER.

FROM SLATTER STREET TAXI TERMINAL(KPC0023) TO WILLOWFONTEIN TAXI TERMINUS / 2356 (KPE0061).

FROM SLATTER STREET, PIETERMARITZ, PINE, MOSES MABHIDA (EDENDALE) SUTHERLAND, F.J. SITHOLE, WILLOWFONTEIN.

ALTERNATIVE ROUTING.

OUTBOUND.

A. PIETERMARITZ, WEST STREET BUS/TAXI STATION, WEST, JABU NDLOVU (LOOP) MOSES MABHIDA (EDENDALE), SUNDERLAND, F. J. SITHOLE, WILLOWFONTEIN

B. PIETERMARITZ, WEST STREET BUS/TAXI STATION, WEST, BURGER, MOSES MABHIDA (EDENDALE),S UTHERLAND, F.J. SITHOLE, WILLOWFONTEIN C. PIETERMARITZ, WEST STREET BUS/TAXI STATION, WEST, PRINCE ALFRED, CAMPDRIFT, MOSES MABHIDA (EDENDALE) SUTHERLAND. F.J.SITHOLE WILLOWFONTEIN.

RESTRICTIONS: ALONG WILLOWFONTEIN ROAD AND F.J. SITHOLE ROAD (FROM10HOO ON SUTHERLAND ROAD), ONLY OFF LOADING OF PASSENGERS IS PERMITTED. THE LOADING OF PASSENGERS ALONG THIS SECTION OF THE ROUTE IS NOT PERMITTED. SPECIAL CONDITIONS: DISPUTES AGAINST WILLOWFONTEIN TAXI ASSOCIATION.



LGKZNG09-2022-JUN

REGION: ALL

Applicant: □ ZENITH CAR RENTAL (PTY)LTD ID NO. 2019/420358/07
Association: NOT AVAILABLE 3)

Existing Licence Holder: \square BARLOWORLD SOUTH AFRICA(PTY)LTD ID NO. 1946/021661/07 5)

Type of application: NORMAL TRANSFER

Vehicle Type: OTHER

11) Region: ETHEKWENI AND ILEMBE

Gazette Number: LGKZNG09-2022-JUN 2)

Applicant Address: PO BOX 1606 DURBAN 4)

4000

Existing Licence Holder Address: P O BOX 1606 DURBAN 6)

4000

 $\textbf{Operating Licence Number:} \ \mathsf{LGKZN1305000023}$ 8)

1 X 7 (SEATED) + 0 (STANDING) 10)

CHARTER SERVICE AND THEIR PERSONAL EFFECTS :FROM KING SHAKA AIRPORT TO PRE-ARRANGE PICK UP POINTS WITHIN THE REPUBLIC OF SOUTH AFRICA AND RETURN 12.1



LGKZNG09-2022-JUN

REGION: ALL

 Application Number: APP0 	140514
--	--------

Applicant: □ ZENITH CAR RENTAL (PTY)LTD ID NO. 2019/420358/07
Association: NOT AVAILABLE 3)

Existing Licence Holder:

BARLOWORLD SOUTH AFRICA(PTY)LTD 5)

Type of application: NORMAL TRANSFER

Vehicle Type: OTHER

Region: ETHEKWENI AND ILEMBE 11)

Gazette Number: LGKZNG09-2022-JUN 2)

Applicant Address: PO BOX 1606 DURBAN 4) 4000

6)

Existing Licence Holder Address: P O BOX 1606 DURBAN

4000

Operating Licence Number: LGKZN1305000019 8)

1 X 7 (SEATED) + 0 (STANDING) 10)

12.1 FROM KING SHAKA AIRPORT TO PRE-ARRANGED PICK UP POINTS WITHIN THE REPUBLIC OF SOUTH AFRICA AND RETURN



LGKZNG09-2022-JUN

REGION: ALL

Application Number: APP0140519

Applicant: SM NGIDI 3) ID NO. 5901165750088
Association: NOT AVAILABLE

Existing Licence Holder: NOT APPLICABLE 5)

ID NO. NOT APPLICABLE

Type of application: NEW OPERATING LICENCE

Vehicle Type: MINIBUS

Region: UGU-OGWINI 11)

2) Gazette Number: LGKZNG09-2022-JUN

4) **Applicant Address:** HIBBERDENE

Existing Licence Holder Address: NOT APPLICABLE 6)

Operating Licence Number: NOTAVAILABLE 8)

1 X 15 (SEATED) + 0 (STANDING) 10)

KZPRERC2868521 - SCHOLARS AND THEIR PERSONAL EFFECTS:
NGIDI RESIDENCE, NKAMBENI AREA TO SEZELA PRIMARY SCHOOL
STARTING POINT IS AT NGIDI RESIDENCE, NKAMBENI AREA AT06HOO MORNING TURN LEFT ON TO ROUTE D1070 NEAR BONGINDUNA L.P. SCHOOL TO
PICK-UP ESIHLE LUKHOZI AND ANDISWA LUKHOZI DUE TO THE DIFFICULTIES WITH DRIVING INTO DRIVEWAY I AM FORCED TO TURN BACK LEFT
BOUND TO PICK-UP LINDO MNGADI, AYABONGA CELE FROM THERE I JOIN ROAD112494 TO PICK-UP CEBO SHAZI AND LWANDILE SBISI FROM THERE I
HAVE TO TURN INTO ROAD D1019 LEFT BOUND TO PICK-UP AWANDE NKOSI AND THEN DRIVE BACK ON TO R01 AND TURN TO THE RIGHT TO PICK
BOY MPISANE FROM THE OLD MAIN ROAD R102, I TURN RIGHT TO N TO D1019 TO PICK-UP BOY MBHELE AND GIRL MPISANE AND THEN TURN INTO THE
N2 NORTH BOUND TRANSPORTING THE LEARNERS TO SEZELA PRIMARY SCHOOL. WE REACH SCHOOL AT07H30 WAY BEFORE THE SIREN SOUND.
AFTER SCHOOL CLOSING AT14H30, I ALWAYS START BY DROPPING THEM OFF BY HAVING THE LEARNERS THAT WAS PICKED UP LAST AT HOME
FIRST MEANING THE DROP OFF ROUTINE IS THE EXACT REVERSE OF THE PICKUP ROUTINE. THE AFTERNOON DROP OFF IS ALWAYS COMPLETED BY
16H35. 12.1



LGKZNG09-2022-JUN

REGION: ALL

Application Number: APP0140520

Applicant: NJ RADEBE 3) ID NO. 5205055275085 Association: NOT AVAILABLE

Existing Licence Holder: NOT APPLICABLE 5)

ID NO. NOT APPLICABLE

Type of application: NEW OPERATING LICENCE

Vehicle Type: MINIBUS

Region: UGU-OGWINI 11)

12.1

2) Gazette Number: LGKZNG09-2022-JUN

4) **Applicant Address:** P.O BOX 28488 SEZELA

Existing Licence Holder Address: NOT APPLICABLE 6)

Operating Licence Number: NOTAVAILABLE 8)

1 X 14 (SEATED) + 0 (STANDING) 10)

KZPRERC2868472 - SCHOLARS AND THEIR PERSONAL EFFECTS:
RADEBE RESIDENCE, NKAMBENI AREA TO SEZELA PRIMARY SCHOOL
STARTING POINT IS AT RADEBE RESIDENCE, NKAMBENI AREA ATÓ O'CLOCK IN THE MORNING (06H00), TURN TO THE RIGHT ON TO ROUTE D1099
NEAR BONGINDUNA L.P SCHOOL TO PICK-UP OKUHLE NJILO, DUE TO DIFFICULTIES WHICH DRIVE IN TO DRIVE WAYS, I AM FORCED TO TURN BACK
LEFT BOUND TO PICK-UP NDALO MVUNA, ANDISWA NZAMA AND OKUHLE NDIMANDE, FROM THERE I JOIN ROAD 12494 TO PICK-UP ESIHLE MYENI,
AKHONA MBAMBO, ENHLE HLONGWANA AND HLELO CELE, FROM THERE I HAVE TO TURN INTO ROAD 10:19 LEFT BOUND TO PICK-UP SYAMTHANDA
MSANI AND OKUHLE SHEZI AND THEN DRIVE BACK ON TO RIO2 AND TURN TO THE RIGHT TO PICK UP AZZIE RADEBE AND ASAVEL RADEBE FROM
THERE OLD MAIN ROAD R102, I TURN RIGHT ON TO D10:19BTO PICK-UP AKHONA NJAKAZI AND THEN TURN INTO THE N NORTH BOUND
TRANSPORTING THE LEARNERS TO SEZELA PRIMARY SCHOOL. WE REACH THE SCHOOL ATOT:30 WAY BEFORE THE SIREN SOUND.
AFTER SCHOOL CLOSING AT14:30, I ALWAYS START BY DROPPING THEM OFF AND LEAVING THE LEARNERS THAT WAS PICKED UP LAST AT HOME
FIRST, MEANING THE DROP OFF ROUTINE IS THE EXACT REVERSE OF THE PICK-UP ROUTINE. THE AFTERNOON DROP OFF IS ALWAYS COMPLETED
BY 16:35.



LGKZNG09-2022-JUN

REGION: ALL

Application Number: APP0140522

Applicant: R SHAZI 3) ID NO. 5805265458080 Association: NOT AVAILABLE

Existing Licence Holder: NOT APPLICABLE 5)

ID NO. NOT APPLICABLE

Type of application: NEW OPERATING LICENCE

Vehicle Type: MINIBUS

Region: UGU-OGWINI 11)

2) Gazette Number: LGKZNG09-2022-JUN

4) **Applicant Address:** HIBBERDENE

Existing Licence Holder Address: NOT APPLICABLE 6)

Operating Licence Number: NOTAVAILABLE 8)

1 X 15 (SEATED) + 0 (STANDING) 10)

KZPRERC2868423 - SCHOLARS AND THEIR PERSONAL EFFECTS:
SHAZI RESIDENCE, NYANGWINI AREA TO SEZELA PRIMARY SCHOOL
STARTING POINT IS MY RESIDENCE - SHAZI RESIDENCE, NYANGWINI AREA AT06H:00AM TO PICK UP LUBANZI SHAZI AND SIPHOKAZI MCHUNU AT THE
GATE THEN TURN RIGHT TO L24 STRAIGHT UP THEN TURN RIGHT TO D954 TO PICK-UP EMIHLE MTHEMBU, JUNIOR MTHEMBU AND OHAWE NYUSWA
AT THE GATE AND TURN BACK TO 12494 TURN RIGHT STRAIGHT TO R102 TURN LEFT AND JOIN L2680 PASSING NYANGWINI CLINIC TO PICK-UP
AVUYILE DUBE, NOOBILE ZONDI AND SNO MBELE AT THE GATE TURN BACK TO R02 AND TURN TO D954 STRAIGHT UP TO PICK-UP KHETHELO
MCHUNU, YAMKELO TEMBE, SIBONGA MTHULI, MIMI MTHEMBU AND MELOLUHLE KHUMALO AT THE GATE AND TURN BACK TO R02 AND PROCEED TO
P71 TO PICK-UP NOUBEKO DONCABE AT THE GATE AND TURN BACK TO JOIN F1 STRAIGHT DOWN TO JOIN N2 DURBAN OFF RAMP ON THE LEFT,
DRIVE TO R102 TURN RIGHT TO SEZELA PRIMARY SCHOOL AND DROP-OFF MTHEMBU, JUNIOR MTHEMBU, LUBANZI SHAZI, KHETHETO MCHUNU,
NYUSWA AND NOUBEKO DONCABE. DESTINATION REACHED A T07:20. 12.1 NYUSWA AND NQUBEKO DONCABE. DESTINATION REACHED AT07:20.
AT 14:30 START TO PICK UP AT SEZELA PRIMARY SCHOOL THEN PROCEED TO NYANGWINI AND DROP THEM ACCORDING TO PICK-UP IN THE MORNINI AND FINISH AT 16:30PM.



LGKZNG09-2022-JUN

REGION: ALL

Applicant: □ ZENITH CAR RENTAL (PTY)LTD ID NO. 2019/420358/07
Association: NOT AVAILABLE 3)

Existing Licence Holder:

BARLOWORLD SOUTH AFRICA(PTY)LTD 5)

Type of application: NORMAL TRANSFER

Vehicle Type: OTHER

12.1

11) Region: ETHEKWENI AND ILEMBE

Gazette Number: LGKZNG09-2022-JUN 2)

Applicant Address: PO BOX 1606 DURBAN 4) 4000

Existing Licence Holder Address: P O BOX 1606 DURBAN 6)

4000

Operating Licence Number: LGKZN1305000009 8)

1 X 4 (SEATED) + 0 (STANDING) 10)

CHARTER SERVICES AND THEIR PERSONAL EFFECTS: FROM KING SHAKA AIRPORT TO PRE ARRANGED PICK UP WITHIN THE REPUBLIC OF SOUTH AFRICA AND RETURN.



LGKZNG09-2022-JUN

REGION: ALL

Applicant: □ ZENITH CAR RENTAL (PTY)LTD ID NO. 2019/420358/07
Association: NOT AVAILABLE 3)

Existing Licence Holder:

BARLOWORLD SOUTH AFRICA (PTY)LTD 6) 5)

Type of application: NORMAL TRANSFER

Vehicle Type: OTHER

12.1

11) Region: ETHEKWENI AND ILEMBE

Gazette Number: LGKZNG09-2022-JUN 2)

Applicant Address: PO BOX 1606 DURBAN 4)

4000

Existing Licence Holder Address: P O BOX 1606 DURBAN

4000

 $\textbf{Operating Licence Number:} \ LGKZN1305000212$ 8)

1 X 7 (SEATED) + 0 (STANDING) 10)

KZPRERC2733477 - CHARTER SERVICE AND THEIR PERSONAL EFFECTS.

FROM KING SHAKA INTERNATIONAL AIRPORT TO PRE-ARRANGED COLLECTION POINTS WITHIN THE PROVINCE OF KWAZULU NATAL.



LGKZNG09-2022-JUN

REGION: ALL

1)	Application	Number:	APP01	40534
----	-------------	---------	-------	-------

Applicant: □ ZENITH CAR RENTAL (PTY)LTD ID NO. 2019/420358/07
Association: NOT AVAILABLE 3)

Existing Licence Holder:

BARLOWORLD SOUTH AFRICA(PTY)LTD 5)

KZPRERC2733477 - CHARTER SERVICE AND THEIR PERSONAL EFFECTS.

Type of application: NORMAL TRANSFER

Vehicle Type: OTHER

12.1

11) Region: ETHEKWENI AND ILEMBE

Gazette Number: LGKZNG09-2022-JUN 2)

Applicant Address: PO BOX 1606 DURBAN 4) 4000

Existing Licence Holder Address: P O BOX 1606 DURBAN 6)

4000

Operating Licence Number: LGKZN1305000224 8)

1 X 4 (SEATED) + 0 (STANDING) 10)

FROM KING SHAKA INTERNATIONAL AIRPORT TO PRE-ARRANGED COLLECTION POINTS WITHIN THE PROVINCE OF KWAZULU NATAL.



LGKZNG09-2022-JUN

REGION: ALL

Application Number: APP0140535

Applicant: □ ZENITH CAR RENTAL (PTY)LTD ID NO. 2019/420358/07
Association: NOT AVAILABLE 3)

Existing Licence Holder: \square BARLOWORLD SOUTH AFRICA(PTY)LTD ID NO. 1946/021661/07 5)

Type of application: NORMAL TRANSFER

Vehicle Type: OTHER

Region: ETHEKWENI AND ILEMBE 11)

Gazette Number: LGKZNG09-2022-JUN 2)

Applicant Address: PO BOX 1606 DURBAN 4)

4000

Existing Licence Holder Address: P O BOX 1606 DURBAN 6)

4000

Operating Licence Number: LGKZN1305000248 8)

1 X 4 (SEATED) + 0 (STANDING) 10)

12.1 KZPRERC2738867 - CHARTER SERVICE AND THEIR PERSONAL EFFECTS :

FROM KING SHAKA INTERNATIONAL AIRPORT TO PRE-ARRANGED PICK UP POINTS WITHIN KWA-ZULU NATAL AND FROM SUCH POINTS TO POINTS WITHIN THE REPUBLIC OF SOUTH AFRICA AND RETURN.



LGKZNG09-2022-JUN

REGION: ALL

Application Number: APP0140537

Applicant: ☐ ZENIT CAR RENTAL (PTY)LTD ID NO. 2019/420358/07
Association: NOT AVAILABLE 3)

Existing Licence Holder: $\hfill \Box$ BARLOWORLD SOUTH AFRICA(PTY)LTD ID NO. 1946/021661/07 5)

Type of application: NORMAL TRANSFER

Vehicle Type: OTHER

Region: ETHEKWENI AND ILEMBE 11)

Gazette Number: LGKZNG09-2022-JUN 2)

Applicant Address: PO BOX 1606 DURBAN 4)

4000 Existing Licence Holder Address: P O BOX 1606 DURBAN

4000

Operating Licence Number: LGKZN1305000188 8)

1 X 4 (SEATED) + 0 (STANDING) 10)

12.1 KZPRERC2738818 - CHARTER SERVICE AND THEIR PERSONAL EFFECTS:

> FROM KING SHAKA AIRPORT TO PRE-ARRANGED PICK UP POINTS WITHIN KWAZULU-NATAL AND FROM SUCH POINTS TO POINTS WITHIN THE REPUBLIC OF SOUTH AFRICA AND RETURN.

6)



LGKZNG09-2022-JUN

REGION: ALL

Application Number: APP0140544

Applicant: VS NGCOBO 3)

ID NO. 6404025253087 Association: NDWEDWE-QADI TAXI ASSOCIATION

Existing Licence Holder: NOT APPLICABLE **ID NO.** NOT APPLICABLE 5)

Type of application: NEW OPERATING LICENCE

Vehicle Type: MINIBUS TAXI

Region: GREATER NORTH 11)

2) Gazette Number: LGKZNG09-2022-JUN

4) **Applicant Address:**

62 CORNFIELD CRESCENT NEWLANDS WEST

Existing Licence Holder Address: NOT APPLICABLE 6)

8) Operating Licence Number: LGKZN1403001113

1 X 9-16 (SEATED) + 0 (STANDING) 10)

12.1

2206LS2206LS20053528 - EMKHABELA RANK TO DURBAN
FROM EMKHABELA RANK TO DURBAN: EMKHABELA RANK TURN RIGHT INTO NEW ROAD(A3825), PROCEED TO ESKEBHENI AREA INTO OLD ROAD
(P259), TURN RIGHT EMATABETULU ROAD (D1610) FROM EMATABETULU ROAD (D1610), TURN RIGHT INTO OLD ROAD (P259), TURN RIGHT INTO (P100),
TURN RIGHT INTO INANDA ROAD (M25), INTO KWAMASHU HIGHWAY (R102), INTO NORTH COAST ROAD (R102), INTO UMGENI ROAD (R102), INTO
SOLDIERS WAY AND RIGHT INTO SOLDIERS WAY TAXI RANK.
2.FROM SOLDIERS WAY TAXI RANK, TURN RIGHT INTO FIELD STREET INTO ALBERT STREET (R102),INTO UMGENI ROAD (R102),INTO NORTH COAST
ROAD (R102),INTO KWAMASHU HIGHWAY, INTO INANDA ROAD (M25), TURN LEFT INTO (P100), TURN LEFT INTO OLD ROAD (P259), TURN LEFT INTO NEW
ROAD (A3825) BACK INTO OLD ROAD (P259), TURN RIGHT INTO EMATABETULU ROAD (D1610),BACK TO EMKHABELA RANK.ALTERNATIVELY
3.FROM SOLDIERS WAY RANK TURN RIGHT INTO FIELD STREET, TURN LEFT INTO DEPOID STREET INTO CANONGATE ROAD,INTO 18 FREEWAY, TURN LEFT INTO NEW AND ROAD (M25), TURN LEFT INTO OLD ROAD (P259), TURN LEFT INTO (P100), TURN LEFT INTO RIGHT INTO N2 FREEWAY, TURN LEFT INTO KWAMASHU HIGHWAY, INTO INANDA ROAD(M25), TURN LEFT INTO (P100), TURN LEFT INTO OLD ROAD (P259), TURN RIGHT INTO NEW ROAD (A3825),BACK INTO OLD ROAD(P259) TURN RIGHT INTO EMATABETHULU ROAD (D1610) TO EMKHABELA RANK



LGKZNG09-2022-JUN **REGION: ALL**

Application Number: APP0140556

Applicant: FS MZINDLE 3) ID NO. 7001018353087 Association: NOT AVAILABLE

Existing Licence Holder: NOT APPLICABLE 5)

ID NO. NOT APPLICABLE

Type of application: NEW OPERATING LICENCE

Vehicle Type: MINIBUS

Region: UGU-OGWINI 11)

2) Gazette Number: LGKZNG09-2022-JUN

4) **Applicant Address:** PO BOX 620 UVONGO 4270

Existing Licence Holder Address: NOT APPLICABLE 6)

Operating Licence Number: NOTAVAILABLE 8)

1 X 15 (SEATED) + 0 (STANDING) 10)

12.1

KZPRERC2868864 - SCHOLARS AND THEIR PERSONAL EFFECTS:
THOKOZA TAVERN, MSIKABA LOCATION (MADWALENI) TO R.A. ENGER PRIMARY SCHOOL
MY START PICK-UP POINT AT06:20 FROM THOKOZA TAVERN, MSIKABA LOCATION (MADWALENI) I PICK-UP LEARNERS NZAMA ASIMBONE, MZINDLE
ANATHI, HLONGWA RONNIE AND SHEZI ZAMOKUHLE ROAD P55 TOWARD NYANDEZULU I TURN TO BOMELA CLINIC WHERE I PICK-UP MBUTHUMA
SNENKOSI AND MBUTHUMA ENHLE, FROM THERE I GO BACK TO JOIN ROAD P55 DOWN TO BETANIA AT WESELI I PICK-UP SHEZI SPHESIHLE, SHEZI
OLUH AND SHEZI BONGUMUSA, FROM THERE I DRIVE DOWN TO SAMBULO WERE I PICK-UP NHLUMAYO ABONGILE & SHEZI ANATHI FROM THERE I
DRIVE DOWN TO BETANIA AT HLABEYAKHE STORE I PICK-UP MZINDLE OWAM, MCHUNU SISIPHO, THUSI SIYAMTHANDA AND MKHIZE ENZOKUHLE,
AFTER THAT I GO BACK TO ROAD P55 AND TURN TO PORT SHEPSTONE AT MARBURG I TURN TO JOIN 1½ AND I TURN TO MY FIRST DROP POINT AT
MERLEWOOD PRIMARY I DROP THEM AT A FRONT GATE, FROM THERE I GO BACK TO JOIN 1½ AND I TURN LEFT TO JOIN MZIMKHULU MILLS ROAD AND
TOT:20. 07:20.

PICK-UP TIME START AT13H00 I DROP THEM ACCORDING TO THEIR PICK-UP POINT IN THE MORNING I FINISH AT15H30.



LGKZNG09-2022-JUN

REGION: ALL

Application Number: APP0140560

3) Applicant: TB MALAKWANA ID NO. 9911045257085 Association: NOT AVAILABLE

Existing Licence Holder: NOT APPLICABLE 5)

ID NO. NOT APPLICABLE

Type of application: NEW OPERATING LICENCE

Vehicle Type: MINIBUS

Region: UTHUKELA 11)

Gazette Number: LGKZNG09-2022-JUN 2)

4) **Applicant Address:** MADADENI

Existing Licence Holder Address: 6)

NOT APPLICABLE

8) Operating Licence Number: NOTAVAILABLE

1 X 15 (SEATED) + 0 (STANDING) 10)

KZPRERC2868276 - SCHOLARS AND THEIR PERSONAL EFFECTS:
D5417 MADADENI SECTION 4 TO LINCOLN HEIGHTS SECONDARY SCHOOL
FROM D5417 MADADENI SECTION 4 MD15ST, JOIN MADT2ST THEN TURN RIGHT, HEAD STRAIGHT UNTI I REACH THE4 WAY STOP, THEN TURN LEFT TO
JOIN MAD7ST AND HEAD STRAIGHT TILL T- JUNCTION THEN TURN RIGHT TO JOIN MAD8ST, HEAD STRAIGHT THEN TURN LEFT TO JOIN MED3ST HEAD
STRAIGHT AND REACH THE T-JUNCTION TURN RIGHT TO JOIN MAD8ST HEAD STRAIGHT WITLEST TO JOIN ME1ST HEAD
STRAIGHT AND REACH THE T-JUNCTION TURN RIGHT TO JOIN MAD8ST HEAD STRAIGHT WILL EFT TO JOIN ME1ST HEAD
STRAIGHT THEN TURN RIGHT TO JOIN ME3SST THEN TURN LEFT AT THE STOP SIGN TO JOIN MB4ST, HEAD STRAIGHT THEN TURN RIGHT TO JOIN
ME3SST, THEN LEFT AT THE STOP SIGN TO JOIN MB1ST CONTINUE STRAIGHT THEN TURN LEFT TO JOIN ME4OST AND STOP AT HOUSE NO.B464
SECTION 5 AND PICK UP 1 CHILD AND MAKE A U-TURN TO JOIN MB1ST AND TURN LEFT TO JOIN ME4OST AND STOP AT HOUSE NO.B464
SECTION 5 AND PICK UP 1 CHILD AND MAKE A U-TURN TO JOIN MB1ST AND TURN LEFT TO JOIN ME4OST AND STOP AT HOUSE NO.B464
SECTION 5 AND PICK UP 1 CHILD AND MAKE A U-TURN TO JOIN MB1ST AND TURN LEFT, TO JOIN MAD3ST CONTINUE STRAIGHT UNTIL THE ROBOTS NEAR SAB BEER WHOLESALER AND TURN RIGHT TO JOIN NDOSI BAMBATHA ROAD, CONTINE
STRAIGHT THEN TURN LEFT TO JOIN MC5T HEAD STRAIGHT UNTIL THE STOP SIGN THEN TURN LEFT TO JOIN MA2ST, HEAD STRAIGHT TURN LEFT,
HEAD STRAIGHT TO JOIN MC2ST AND STOP AT HOUSE NO.M398 AND PICK UP 2 CHILDREN MAKE A U-TURN CONTINUE STAIGHT TO MC2ST THEN TURN LEFT,
HEAD STRAIGHT TO JOIN MAD2ST, THEN TURN LEFT AND HEAD STRAIGHT AND REACH THE STOP SIGN AND TURN LEFT TO JOIN MC3ST HEAD STRAIGHT AND REACH THE STOP SIGN, TURN LEFT TO
JOIN MC33ST HEAD STRAIGHT AND AT THE STOP SIGN AND TURN LEFT TO
JOIN MC33ST HEAD STRAIGHT TO JOIN MC5ST HEAD STRAIGHT TO JOIN MC5ST HEAD STRAIGHT TO JOIN MC5TAIGHT TO JOIN MC5TAIGH 12.1



LGKZNG09-2022-JUN

REGION: ALL

1) Application Number: APP0140573

3) Applicant: SL TSEHLO ID NO. 6403235565082

Association: KWA-MASHU TAXI OWNERS ASSOCIATION

5) Existing Licence Holder: NOT APPLICABLE

ID NO. NOT APPLICABLE

7) Type of application: NEW OPERATING LICENCE

9) Vehicle Type: MINIBUS TAXI

11) Region: GREATER NORTH

2) Gazette Number: LGKZNG09-2022-JUN

4) Applicant Address: 33 EVERFIELD GROVE NEWLANDS EAST DURBAN 4037

6) Existing Licence Holder Address:
NOT APPLICABLE

8) Operating Licence Number: LKNKZN016532

10) 1 X 9-16 (SEATED) + 0 (STANDING)

12.1 2206UW21004R00048158 - KWA-MASHU TOWNSHIP TO DURBAN

FROM KWA-MASHU TAXI RANK, INTO MALANDELA ROAD, INTO INANDA ROAD, INTO INANDA HIGHWAY, RIGHT INTO M, INTO WESTERN FREEWAY (N3) ALONG THE WESTERN FREEWAY (N3), LEFT INTO BEREA ROAD NORTH, INTO OLD DUTCH ROAD, ALICE STREET, RIGHT INTO GREY STREET, LEFT INTO COMMERCIAL, LEFT INTO FIELD STREET TO SOLDIER'S WAY TAXI RANK.

FROM COMMERCIAL ROAD, TURN RIGHT INTO GARDNER STREET, RIGHT INTO PINE STREET TO WESTERN FREEWAY.

FROM SOLDIER'S WAY TAXI RANK, TO FIELD STREET, LEFT INTO LEOPOLD STREET, TO CANNONGATE ROAD, INTO WESTERN FREEWAY (8), INTO N2, INANDA ROAD OFF-RAMP, INANDA HIGHWAY, MALANDELA ROAD.

12.2 2206UB21004R00048164 - FROM KWAMASHU SECTIONS C,D,& B,K & J AND L & M TO DURBAN

2.1 C, D & B:

UBUBANE ROAD, RIGHT INTO ISIGWEGWE ROAD, INTO ISIPINGO ROAD, LEFT INTO AMANZIMTOTI ROAD, LEFT INTO MALANDELA ROAD, INTO INANDA ROAD, INTO INANDA HIGHWAY, RIGHT INTO №, INTO WESTERN FREEWAY (№) ALONG WESTERN FREEWAY (№), LEFT TO BEREA ROAD NORTH, OLD DUTCH ROAD, ALICE STREET, RIGHT INTO GREY STREET, LEFT INTO COMMERCIAL, LEFT INTO FIELD TO SOLDIER'S WAY TAXI RANK.

AI TERNATIVEI Y

FROM COMMERCIAL ROAD, RIGHT GARDNER STREET, RIGHT INTO PINE STREET INTO WESTERN FREEWAY.

ALTERNATIVELY.

MALANDELA ROAD, M25, N2, INTO WESTERN FREEWAY (N3).

2.2 K & J

NKONJANE ROAD, LEFT INTO SIGWACA ROAD, RIGHT INTO PHOTHWE ROAD, RIGHT INTO MPANGELE ROAD, LEFT INTO MCAKA ROAD, LEFT INTO MKHIWANE ROAD, RIGHT INTO NYALA ROAD, INTO UNDLONDLO ROAD, RIGHT INTO MALANDELA ROAD, INANDA ROAD, INTO INDANDA HIGHWAY, RIGHT INTO NZ INTO WESTERN FREEWAY (NB) EAST BOUND, ALONG TO WESTERN FREEWAY (NB), LEFT TO BEREA ROAD NORTH,INTO OLD DUTCH ROAD, ALICE STREET, RIGHT INTO GREY STREET, LEFT INTO COMMERCIAL, LEFT INTO FIELD, TO SOLDIER'S WAY TAXI RANK.

ALTERNATIVELY

FROM COMMERCIAL ROAD, RIGHT INTO GARDNER STREET, RIGHT INTO PINE STREET TO WESTERN FREEWAY.

ALTERNATIVELY.

MALANDELA ROAD, M25, N2, INTO WESTERN FREEWAY (N3).

2.3. L & M

BHEJANE ROAD, RIGHT INTO HLOBANE ROAD, LEFT INTO LUTHULI ROAD, RIGHT INTO ZULU ROAD, LEFT INTO NTOMBELA ROAD, RIGHT INTO MALANDELA ROAD, INTO INANDA ROAD, INTO INANDA HIGHWAY, RIGHT INTO 12 WESTERN FREEWAY (N3) EAST BOUND, ALONG TO WESTERN FREEWAY (N3), LEFT TO BEREA ROAD, INTO OLD DUTCH ROAD, ALICE STREET, RIGHT INTO GREY STREET, LEFT INTO COMMERCIAL, LEFT INTO FIELD STREET, TO SOLDIER'S WAY TAXI RANK.

ALTERNATIVELY.

FROM COMMERCIAL ROAD, RIGHT INTO GARDNER STREET, RIGHT INTO PINE STREET TO WESTERN FREEWAY.

ALTERNATIVELY.

MALANDELA ROAD, M25, N2, INTO WESTERN FREEWAY (N3).

ALTERNATIVELY

NYALA ROAD, LEFT INTO PHITHI, INTO MDONI ROAD, NYALA, INTO MBONDWE ROAD, RIGHT INTO SIBISI ROAD, INTO MKHWANAZI ROAD, LEFT INTO MAKHATHINI ROAD, LEFT INTO MLANGENI ROAD, LEFT INTO NTOMBELA ROAD INTO INANDA ROAD, INTOINANDA HIGHWAY, RIGHT INTO INTO WESTERN FREEWAY (NB), LEFT TO BEREA ROAD NORTH, INTO OLD DUTCH ROAD, ALICE STREET, RIGHT INTO GREY STREET, LEFT INTO COMMERCIAL, LEFT INTO FIELD STREET, TO SOLDIER'S WAY TAXI RANK.

ALTERNATIVELY.

FROM COMMERCIAL ROAD, RIGHT INTO GARDNER STREET, RIGHT INTO PINE STREET TO WESTERN FREEWAY.

ALTERNATIVELY.

MALANDELA ROAD, M25, N2 INTO WESTERN FREEWAY (N3).



LGKZNG09-2022-JUN **REGION: ALL**

2206UW2206RK00048168 - KWA-MASHU TO PINETOWN 12.3

> 3 A. FROM APPROVED TAXI RANK IN KWA-MASHU TO APPROVED TAXI RANK IN PINETOWN VIA BESTER, CROSSROADS DIRECT AND RETURN, ALONG MALANDELA ROAD, LEFT INTO BHEJANE ROAD, ALONG BHEJANE ROAD, LEFT INTO SIBISI ROAD, RIGHT INTO NYALA ROAD, RIGHT INTO BHUNGEZI ROAD, RIGHT INTO NTUZUMA ACCESS, RIGHT INTO M25 ON- RAMP AND PROCEED TO BESTER'S TAXI RANK.

ALONG MALANDELA ROAD, LEFT INTO BHEJANE ROAD, RIGHT INTO ZULU ROAD, LEFT INTO NTOMBELA ROAD, LEFT INTO MALANDELA ROAD AND PROCEED TO CROSSROADS TAXI RANK.

FROM THE RANK AT KWA-MASHU STATION ALONG ANY OF THE ROUTES ABOVE INTO AND ALONG MALANDELA ROAD, INTO INANDA ROAD, RIGHT INTO THE N2, RIGHT INTO M19, ALONG THE M19, INTO ST.JOHN AVENUE, RIGHT INTO OLD MAIN ROAD (M81), LEFT INTO CROMPTON ROAD, RIGHT INTO HILL STREET AND PROCEED TO THE TAXI RANK

12.4 2206UW2206UW00048169 - KWA-MASHU TO STANGER

FROM APPROVED TAXI RANK IN KWA-MASHU TO APPROVED TAXI RANK IN STANGER TO VERULAM ALONG MALANDELA ROAD, RIGHT INTO M25, LEFT INTO THE N2, ALONG THE N2 LEFT INTO M41, ALONG THE M41 RIGHT INTO WICK STREET, LEFT INTO IRELAND STREET, RIGHT INTO WICK STREET, RIGHT INTO R102, PROCEED ALONG R102, PROCEED ALONG R102 TO STANGER DIRECT AND RETURN.

12.5 2206UW2206M100048173 - KWA-MASHU TO POINT

> INWARDS: FROM KWA-MASHU TAXI RANK INTO MALANDELA ROAD, INTO M25 INTO NORTH COAST ROAD, INTO UMGENI ROAD, LEFT INTO ARGYLE ROAD, RIGHT INTO BRICKHILL ROAD, INTO POINT ROAD, DIRECT AND RETURN

OUTWARDS: FROM POINT ROAD, RIGHT INTO BAY TERRACE ROAD, RIGHT INTO STANGER STREET, INTO ARGYLE ROAD, INTO UMGENI ROAD, INTO M25, LEFT INTO MALANDELA ROAD, INTO KWA-MASHU TAXI RANK

12.6 2206UW2206UW00049427 - CONDITIONS:

1. PASSENGERS MAY BE PICKED UP AND /OR SET DOWN ONLY AT DESIGNATED TAXI RANKS OR TAXI STOPS, WHICH SHALL EXCLUDE BUS STOPS.
2. ENTRY OR RANKING ON PRIVATE PROPERTY IS NOT PERMITED WITHOUT THE WRITTEN PERMISSION OF THE LANDLORD, A COPY OF WHICH MUST BE SUPPLIED TO THE BOARD.

3. WITHOUT HAVING ENTERED INTO AN AGREEMENT WITH OTHER OPERATORS ON A COMMON ROUTE AS CONTEMPLATED BY SECTION88(2)(B)OF ACT 22 OF 2000, THE PICKING UP OR SETTING DOWN OF PASSENGERS ON SUCH ROUTE IS NOT PERMITTED. A COPY OF SUCH AGREEMENT MUST BE SUPPLIED TO THE BOARD.

4. A RANKS, WHETHER ON-STREET OR OFF-STREET, ONLY THE TAXIS THAT CAN BE ACCOMODATED IN THE DEMARCATED AREA MAY OCCUPY THE RANK, EXCESS VEHICLES MUST HOLD ELSEWHERE.
5. RANK PERMITS OR LETTERS OF AUTHORITY MUST BE PRODUCED IN RESPECT OF ALL RANKS IN MUNICIPAL AREA, IN PARTICULAR MAJOR TOWNS

5. RANK PERMITS OR LETTERS OF AUTHORITY MUST BE PRODUCED IN RESPECT OF ALL RANKS IN MUNICIPAL AREA, IN PARTICULAR MAJOR TOWN AND CITIES AND IN PARTICULAR INTER-PROVINCIAL DESTINATIONS.
6. THE ALLOCATION OF ANY ROUTE OR PORTION OF A ROUTE IS SUBJECT TO THE CONDITION THAT IT HAS BEEN APPROVED AND ALLOCATED IN GOOD FAITH AND THAT SUCH ROUTE WILL BE INVALID SHOULD IT TRANSPIRE THAT THE ROUTE OR PORTION THEREOF WILL, OR HAS CAUSED CONFLICT DUE TO IT HAVING BEEN APPROVED BASED ON INCORRECT OR FALSE INFORMATION SUPPLIED TO THE BOARD OR AS A RESULT OF AN ERRORS. IN SUCH INSTANCE THE OPERATING LICENCE MUST BE RETURNED TO THE BOARD FOR CORRECTION.
7. THE VEHICLE MUST BE COVERED BY MOTOR VEHICLE INSURANCE AS WELL AS PERSONAL LIABILITY INSURANCE.



LGKZNG09-2022-JUN

REGION: ALL

1	Application	Number:	APP0140579
---	-------------	---------	------------

Applicant: □ ZENITH CAR RENTAL (PTY)LTD ID NO. 2019/420358/07
Association: NOT AVAILABLE 3)

Existing Licence Holder: \square BARLOWORLD SOUTH AFRICA(PTY)LTD ID NO. 1946/021661/07 5)

Type of application: NORMAL TRANSFER

Vehicle Type: OTHER

Region: ETHEKWENI AND ILEMBE 11)

Gazette Number: LGKZNG09-2022-JUN 2)

Applicant Address: PO BOX 1606 DURBAN 4) 4000

4000

6)

Existing Licence Holder Address: P O BOX 1606 DURBAN

 $\textbf{Operating Licence Number:} \ LGKZN1305000213$ 8)

1 X 6 (SEATED) + 0 (STANDING) 10)

KZPRERC2734408 - CHARTER SERVICE AND THEIR PERSONAL EFFECTS FROM KING SHAKA INTERNATIONAL AIRPORT TO PRE-ARRANGED COLLECTION POINTS WITHIN THE PROVINCE OF KWA-ZULU NATAL. 12.1



LGKZNG09-2022-JUN

REGION: ALL

Applicant: □ ZENITH CAR RENTAL (PTY)LTD ID NO. 2019/420358/07
Association: NOT AVAILABLE 3)

Existing Licence Holder:

BARLOWORLD SOUTH AFRICA(PTY)LTD 5)

Type of application: NORMAL TRANSFER

Vehicle Type: OTHER

11) Region: ETHEKWENI AND ILEMBE

12.1

KZPRERC2778508 - CHARTER SERVICE

Gazette Number: LGKZNG09-2022-JUN 2)

Applicant Address: PO BOX 1606 DURBAN 4) 4000

6)

Existing Licence Holder Address: P O BOX 1606 DURBAN

4000

Operating Licence Number: LGKZN1305000249 8)

1 X 4 (SEATED) + 0 (STANDING) 10)

FROM KING SHAKA AIRPORT TO PRE-ARRANGED PICK UP POINTS WITHIN THE REPUBLIC OF SOUTH AFRICA AND RETURN.



LGKZNG09-2022-JUN

REGION: ALL

Applicant: ☐ ZENITH CARE RENTAL (PTY)LTD ID NO. 2019/420358/07
Association: NOT AVAILABLE 3)

Existing Licence Holder:

BARLOWORLD SOUTH AFRICA(PTY)LTD 5)

CHARTER SERVICES AND THEIR PERSONAL EFFECTS.

Type of application: NORMAL TRANSFER

Vehicle Type: OTHER

12.1

11) Region: ETHEKWENI AND ILEMBE

Gazette Number: LGKZNG09-2022-JUN 2)

Applicant Address: PO BOX 1606 DURBAN 4) 4000

Existing Licence Holder Address: P O BOX 1606 DURBAN 6)

4000

Operating Licence Number: LGKZN1305000007 8)

1 X 7 (SEATED) + 0 (STANDING) 10)

FROM KING SHAKA AIRPORT TO PRE ARRANGED PICK UP WITHIN THE REPUBLIC OF SOUTH AFRICA AND RETURN.



LGKZNG09-2022-JUN

REGION: ALL

1)	Application Number: APP0140590	2)
3)	Applicant: ☐ SECOND BEAT TRANSPORT SERVICES AND SUPPLIERS ID NO. 2010/116899/23	4)

Association: NOT AVAILABLE

5)

Existing Licence Holder: NOT APPLICABLE ID NO. NOT APPLICABLE

Type of application: NEW OPERATING LICENCE

Vehicle Type: BUS

11) Region: UTHUKELA

Gazette Number: LGKZNG09-2022-JUN

Applicant Address: P.O BOX 512 MONDLO

Existing Licence Holder Address: NOT APPLICABLE 6)

Operating Licence Number: NOTAVAILABLE 8)

1 X 36+ (SEATED) + 0 (STANDING) 10)

KZPRERC2868325 - FROM BLOCK B306 MONDLO, VRYHEID TO PRE-ARRANGED PICK-UP POINTS WITHIN THE PROVINCE OF KWAZULU NATAL AND RETURN. 12.1

CONTINUES ON PAGE 258 OF BOOK 3

Printed by and obtainable from the Government Printer, Bosman Street, Private Bag X85, Pretoria, 0001. Contact Centre Tel: 012-748 6200. eMail: info.egazette@gpw.gov.za Publications: Tel: (012) 748 6053, 748 6061, 748 6065



Vol: 16

KwaZulu-Natal Province KwaZulu-Natal Province Isifundazwe saKwaZulu-Natali

Provincial Gazette • Provinsiale Koerant • Igazethi Yesifundazwe

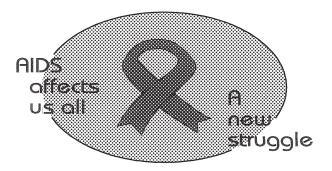
(Registered at the post office as a newspaper) • (As 'n nuusblad by die poskantoor geregistreer) (Irejistiwee njengephephandaba eposihhovisi)

PIETERMARITZBURG

30 JUNE 2022 30 JUNIE 2022

Part 3 of 3

We all have the power to prevent AIDS



Prevention is the cure

AIDS HEWUNE

No: 2424

0800 012 322

DEPARTMENT OF HEALTH

N.B. The Government Printing Works will not be held responsible for the quality of "Hard Copies" or "Electronic Files" submitted for publication purposes





2)

4)



GAZETTE

LGKZNG09-2022-JUN

REGION: ALL

Application Number: APP0140591

Applicant: ☐ ZULULAND REGIONAL TAXI COUNCIL ID NO. 2017/375635/07
Association: NOT AVAILABLE 3)

Type of application: NEW OPERATING LICENCE

Vehicle Type: BUS 11) Region: UTHUKELA

Existing Licence Holder: NOT APPLICABLE **ID NO.** NOT APPLICABLE 5)

Applicant Address: P.O BOX 512 MONDLO Existing Licence Holder Address: NOT APPLICABLE 6)

Operating Licence Number: NOTAVAILABLE 8)

Gazette Number: LGKZNG09-2022-JUN

1 X 36+ (SEATED) + 0 (STANDING) 10)

KZPRERC2868325 - FROM BLOCK B306 MONDLO, VRYHEID TO PRE-ARRANGED PICK-UP POINTS WITHIN THE PROVINCE OF KWAZULU NATAL AND RETURN. 12.1



LGKZNG09-2022-JUN

REGION: ALL

Application Number: APP0140596

3) Applicant: L MKHIZE ID NO. 5006270346085

Association: CATOR-MANOR TAXI ASSOCIATION

Existing Licence Holder: NOT APPLICABLE 5) **ID NO. NOT APPLICABLE**

Type of application: NEW OPERATING LICENCE

Vehicle Type: MINIBUS TAXI

Region: DURBAN CENTRAL 11)

Gazette Number: LGKZNG09-2022-JUN 2)

Applicant Address: 4) 159 GLEN ROAD WOODLANDS

Existing Licence Holder Address: 6) NOT APPLICABLE

8) Operating Licence Number: LGKZN1303000385

1 X 9-16 (SEATED) + 0 (STANDING) 10)

12.1 21004R21004R00047783 - DURBAN METRO TO DURBAN METRO

INWARD JOURNEY

FROM RANK NO.70 (DUNBAR ROAD) CATO MANOR TO DURBAN (CANONGATE SOUTH TAXI RANK)

FROM RANK NO.70 ON DUNBAR ROAD, ALONG DUNBAR ROAD, RIGHT INTO WIGGINS ROAD, LEFT INTO BELLAIR ROAD, RIGHT INTO JAN SMUTS HIGHWAY, LEFT INTO BRICKFIELD ROAD, LEFT INTO RANDLES ROAD, LEFT INTO AN ON-RAMP TO THE WESTERN FREEWAY, (III), EASTBOUND, (N3), ALONG THE N3, LEFT INTO AN OFF-RAMP TO BEREA ROAD NORTH, ALONG BEREA ROAD NORTH, INTO OLD DUTCH ROAD, RIGHT INTO MARKET ROAD, RIGHT INTO LEOPOLD STREET, INTO CANONGATE ROAD AND PROCEED TO THE END POINT AT CANONGATE SOUTH TAXI RANK.

FROM CANONGATE ROAD SOUTH TAXI RANK (DURBAN) TO STARTING POINT: RANK NO70 (DURBAR ROAD) CATO MANOR.

INTO CANONGATE ROAD, INTO WESTERN FREEWAY (NB), WESTBOUND, LEFT INTO AN OFF-RAMP TO BRICKFIELD ROAD, LEFT INTO BRICKFIELD ROAD, RIGHT INTO JAN SMUTS HIGHWAY, LEFT INTO BELLAIR ROAD, RIGHT INTO WIGGINS ROAD, LEFT INTO DUNBAR ROAD, ALONG DUNBAR ROAD AND PROCEED TO RANK NO:70 ON DUNBAR ROAD.

FROM VICTORIA STREET TAXI STOP TO STARTING POINT: RANK NOTO (DUNBAR ROAD) CATO MANOR.

FROM PICK UP POINT ON VICTORIA STREET, RIGHT INTO QUEEN STREET, RIGHT INTO RUSSEL STREET, LEFT INTO LEOPOLD STREET, INTO CANONGATE ROAD, INTO THE WESTERN FREEWAY (NS) WESTBOUND, LEFT INTO AN OFF-RAMP TO BRICKFIELD ROAD, LEFT INTO BRICKFIELD ROAD, RIGHT INTO JAN SMUTS HIGHWAY, LEFT INTO BELLAIR ROAD, RIGHT INTO WIGGINS ROAD, LEFT INTO DUNBAR ROAD, ALONG DUNBAR ROAD AND PROCEED TO RANK NO:70 ON DUNBAR ROAD.

12.2 21004R21004R00047727 - CATO MANOR TO DURBAN

INWARD JOURNEY FROM RANK NO. 70 (DURBAR ROAD) CATO MANOR TO DURBAN (VICTORIA STREET TAXI STOP)

FROM RANK NO.70 ON DURBAR ROAD, ALONG DUNBAR ROAD, RIGHT INTO WIGGINS ROAD, LEFT INTO BELLAIR ROAD, RIGHT INTO JAN SMUTS HIGHWAY, LEFT INTO BRICKFIELD ROAD, LEFT INTO RANDLES ROAD, LEFT INTO AN ONRAMP TO THE WESTERN FREEWAY (N), EASTBOUND, ALONG THE N3, LEFT INTO AN OFF-RAMP T BEREA ROAD NORTH, RIGHT INTO BOTANIC GARDENS ROAD, LEFT INTO BEREA ROAD SOUTH, INTO BEREA ROAD INTO WEST STREET LEFT INTO FIELD STREET LEFT INTO QUEENS STREET RIGHT INTO VICTORIA STREET TO THE END OF POINT ON VICTORIA STREET OPPOSITE SOLDIERS 'WAY BUS RANK.

ACLIANATIVE - NOOTE
FROM RANK NO.70 ON DUNBAR ROAD ALONG DUNBAR ROAD, LEFT INTO BOOTH ROAD INTO FRANCOIS ROAD, LEFT INTO UMBILO ROAD [RIGHT INTO BEREA ROAD INTO WEST STREET OR INTO GALE STREET, RIGHT INTO MOORE ROAD, LEFT INTO WARWICK AVENUE (ALONG WARWICK AVENUE, LEF INTO CANONGATE ROAD AND PROCEED TO CANONGATE SOUTH TAXI RANK) OR (RIGHT INTO WEST STREET)] - LEFT INTO FIELD STREET, LEFT INTO QUEEN STREET, RIGHT INTO VICTORIA STREET TO THE END POINT ON VICTORIA STREET OPPOSITE SOLDIERS WAY BUS RANK.

RESTRICTED FROM PICKING UP ALONG BEREA ROAD SOUTH AND WEST STREET



LGKZNG09-2022-JUN

REGION: ALL

239GUT20018400047779 - PUTNEY PLACE (ENSIMBINI) TO DURBAN TAXI RANK 12.3

ENSIMBINI (PUTNEY PLACE) TO DURBAN (VICTORIA STREET TAXI STOP).

FROM THE STARTING POINT AT THE INTERSECTION OF NUBIAN AVENUE AND PUTNEY PLACE/STAFFORD CRESCENT, ALONG NUBIAN AVENUE, LEFT INTO BOROUGH ROAD, LEFT INTO DUNBAR ROAD, RIGHT INTO WIGGINS ROAD, LEFT INTO BELLAIR ROAD, RIGHT INTO JAN SMUTS HIGHWAY LEFT INTO BRICKFIELD ROAD, LEFT INTO RANDLES ROAD, LEFT INTO AN ON-RAMP TO THE WESTERN FREEWAY (N)EASTBOUND, ALONG THE N3, LEFT INTO AN OFF-RAMP TO BEREA ROAD NORTH, RIGHT INTO BOTANIC GARDENS ROAD, LEFT INTO BEREA ROAD SOUTH, INTO BEREA ROAD INTO WEST STREET, LEFT INTO FIELD STREET, LEFT INTO QUEENS STREET, RIGHT INTO VICTORIA STREET TO THE END POINT OF VICTORIA STREET OPPOSITE SOLDIER'S WAY BUS RANK

ALTERNATIVE

FROM THE STARTING POINT AT THE INTERSECTION OF NUBIAN AVENUE AND PUTNEY PLACE/STAFFORD CRESCENT, ALONG NUBIAN AVENUE, RIGHT INTO BOROUGH ROAD, RIGHT INTO DUNBAR ROAD, LEFT INTO BOOTH ROAD, INTO FRANCOIS ROAD, LEFT INTO UMBILO ROAD (RIGHT INTO BEREA ROAD INTO WEST STREET OR INTO GALE STREET, RIGHT INTO MOORE ROAD, LEFT INTO WARWICK AVENUE (ALONG WARWICK AVENUE, LEFT INTO CANONICATE ROAD AND PROCEED TO CANONIGATE SOUTH TAXI RANK) OR RIGHT INTO WEST STREET, LEFT INTO FIELD STREET, LEFT INTO QUEEN STREET, RIGHT INTO VICTORIA STREET TO THE END POINT ON VICTORIA STREET OPPOSITE SOLDIER'S WAY BUS RANK. INWARD JOURNEY - FROM ENSIMBINI (PUTNEY PLACE) TO DURBAN (CANONIGATE SOUTH TAXI RANK) FROM THE STARTING POINT AT THE INTERSECTION OF NUBIAN AVENUE AND PUTNEY PLACE/STAFFORD CRESCENT, ALONG NUBIAN AVENUE, LEFT INTO BOROUGH ROAD, LEFT INTO DUNBAR ROAD, RIGHT INTO WIGGINS ROAD, LEFT INTO AN ON-RAMP TO THE WESTERN FREEWAY(NS), EASTBOUND, ALONG THE NS, LEFT INTO DUNBAR ROAD, RIGHT INTO WIGGINS ROAD, DICHT INTO MODE PLOAD BIGHT INTO MIGHT PLOAD BIGHT INTO INTO OLD DUTCH ROAD, RIGHT INTO MARKET ROAD, RIGHT INTO LEOPOLD STREET, INTO CANONGATE ROAD AND PROCEED TO THE END POINT AT CANONGATE ROAD SOUTH TAXI RANK.

RESTRICTED FROM PICKING UP ALONG BEREA ROAD SOUTH AND WEST STREET.

FROM CANONGATE SOUTH TAXI RANK (DURBAN) TO: ENSIMBINI (PUTNEY PL.) INTO CANONGATE ROAD, INTO THE WESTERN FREEWAY, (S), WESTBOUND LEFT INTO AN OFF-RAMP TO BRICKFIELD ROAD, LEFT INTO BRICKFIELD ROAD, RIGHT INTO JAN SMUTS HIGHWAY, LEFT INTO BELLAIR ROAD, RIGHT INTO WIGGINS ROAD, LEFT INTO DUNBAR ROAD, RIGHT INTO BOROUGH ROAD, RIGHT INTO NUBIAN AVENUE AND PROCEED TO THE END POINT AT THE INTERSECTION OF NUBIAN AVENUE AND PUTNEY PLACE AND STAFFORD CRESCENT.
RETURN JOURNEY - FROM VICTORIA STREET TAXI STOP TO STARTING POINT: ENSIMB.

12.4

21004R21004R00047785 - CATO MANOR (DUNBAR ROAD) TO DURBAN (CANNON GATE SOUTH)
FROM RANK NO.70 DUNBAR ROAD, ALONG DUNBAR ROAD, CROSS OVER BOOTH ROAD, INTO RIDGE VIEW ROAD, LEFT INTO SUNDERLAND ROAD,
LEFT INTO UMKUBAAN DRIVE, RETURN ALONG UMKUBAAN DRIVE, RIGHT INTO RIDGE VIEW ROAD, RIGHT INTO BOOTH ROAD, LEFT INTO BELLAIR ROAD, AND PROCEED ALONG BELLAIR ROAD TO THE RANK ON BELLAIR ROAD, AND PROCEED ALONG BELLAIR ROAD, RIGHT INTO JAN SMUTS
HIGHWAY, LEFT INTO BRICKFIELD ROAD, LEFT INTO RANDLES ROAD, LEFT INTO AN ON-RAMP TO THE WESTERN FREEWAY (N), EASTBOUND, ALONG
THE N3, LEFT INTO AN OFF-RAMP TO BEREA ROAD NORTH INTO OLD DUTCH ROAD, RIGHT INTO MARKET STREET, RIGHT INTO LEOPOLD STREET, INTO CANONGATE SOUTH TAXI RANK

RIGHT INTO BOTANIC GARDENS ROAD, LEFT INTO BEREA ROAD SOUTH, INTO BEREA ROAD, INTO WEST STREET, LEFT INTO FIELD STREET, LEFT INTO QUEEN STREET, RIGHT INTO VICTORIA STREET TO THE END POINT ON VICTORIA STREET OPPOSITE SOLDIERS WAY BUS RANK AND RETURN AS PER 4.2 OR 4.4

FROM VICTORIA STREET TAXI STOP TO STARTING POINT: RANK NO70 (DUNBAR ROAD) CATO MANORS FROM PICK UP POINT ON VICTORIA STREET, RIGHT INTO QUEEN STREET, RIGHT INTO RUSSEL STREET, LEFT INTO LEOPOLD STREET, INTO CANONGATE ROAD INTO THE WESTERN FREEWAY (NB), WESTBOUND, LEFT INTO AN OFF-RAMP TO BRICKFIELD ROAD, LEFT INTO BRICKFIELD, RIGHT INTO JAN SMUTS HIGHWAY, LEFT INTO BELLAIR ROAD, RIGHT INTO WIGGINS ROAD, LEFT INTO DUNBAR ROAD, ALONG DUNBAR ROAD AND PROCEED TO RANK NO: 70 DUNBAR

INTO GALE STREET, RIGHT INTO MOORE ROAD, LEFT INTO WARWICK AVENUE, [ALONG WARWICK AVENUE, LEFT INTO CANONGATE ROAD AND PROCEED TO CANONGATE SOUTH TAXI RANK] AND RETURN AS PER4.2

FROM CANONGATE SOUTH TAXI RANK, INTO CANONGATE ROAD, INTO WESTERN FREEWAY 18, WESTBOUND, LEFT INTO CANONGATE ROAD, INTO AN OFF-RAMP TO BRICKFIELD ROAD, RIGHT INTO JAN SMUTS HIGHWAY, LEFT INTO BELLAIR ROAD PROCEED LEFT INTO BOOTH ROAD, LEFT INTO RIDGE VIEW ROAD, LEFT INTO SUNDERLAND ROAD, LEFT INTO UMKUBAAN DRIVE, RETURN ALONG UMKUBAAN DRIVE, RIGHT INTO RIDGE VIEW ROAD, ACROSS BOOTH ROAD INTO DUNBAR ROAD AND PROCEED TO RANK NO: 70 ON DUNBAR ROAD.



LGKZNG09-2022-JUN

REGION: ALL

Application Number: APP0140601

Applicant: □ ZENITH CAR RENTAL (PTY)LTD ID NO. 2019/420358/07
Association: NOT AVAILABLE 3)

Existing Licence Holder: \square BARLOWORLD SOUTH AFRICA(PTY)LTD ID NO. 1946/021661/07 5)

Type of application: NORMAL TRANSFER

Vehicle Type: OTHER

Region: ETHEKWENI AND ILEMBE 11)

Gazette Number: LGKZNG09-2022-JUN 2)

Applicant Address: PO BOX 1606 DURBAN 4)

4000 Existing Licence Holder Address: P O BOX 1606 DURBAN

4000 Operating Licence Number: LGKZN1305000247 8)

1 X 4 (SEATED) + 0 (STANDING) 10)

12.1 KZPRERC2738867 - CHARTER SERVICE AND THEIR PERSONAL EFFECTS :

> FROM KING SHAKA INTERNATIONAL AIRPORT TO PRE-ARRANGED PICK UP POINTS WITHIN KWA-ZULU NATAL AND FROM SUCH POINTS TO POINTS WITHIN THE REPUBLIC OF SOUTH AFRICA AND RETURN.

6)

3)



GAZETTE

LGKZNG09-2022-JUN

REGION: ALL

Application Number: APP0140626

Applicant: LT GUMEDE ID NO. 8009140627087

Association: ESIKHAWINI TAXI ASSOCIATION

Existing Licence Holder: NK DLAMINI 5)

ID NO. 4609075306088

Type of application: NORMAL TRANSFER

Vehicle Type: MINIBUS

Region: KING CETSHWAYO 11)

Gazette Number: LGKZNG09-2022-JUN 2)

Applicant Address: 4) **ESIKHAWINI**

Existing Licence Holder Address: 6) PO BOX 1309

EMPANGENI

8) Operating Licence Number: LGKZN0703001658

10) 1 X 13 (SEATED) + 0 (STANDING)

12.1 2207YW2207W300050655 - ESIKHAWINI (MPEMBENI) TO RICHARDS BAY

DEPART ESIKHAWINI TAXI RANK, TURN RIGHT INTO MTHOMBONI ROAD, CARRY STRAIGHT ACROSS MDLEBE MPUMA ROBOTS ALONG **18**87 TO MPEMBENI (LEXON TEA ROOM), TURN BACK ALONG **18**87, STRAIGHT DOWN THE B10 (P106), PAST MADLANKALA, TURN RIGHT INTO R34 (JOHN ROSS PARKWAY), TURN LEFT INTO WEST CENTRAL ARTERIAL, CARRY STRAIGHT TO BULLION BOULEVARD, THEN LEFT INTO TAXI CITY RANK RICHARDSBAY ALONG THE SAME ROUTE.

12.2 2207YW2207W300050647 - ESIKHAWINI TO RICHARDSBAY

> DEPART ESIKHAWINI TAXI RANK. TURN LEFT INTO MTHOMBONI ROAD. RIGHT INTO MDLEBE MPUMA (EAST). INTO MELONI (906), CARRY STRAIGHT DOWN THE B10 (P106), PAST MADLANKALA, TURN RIGHT INTO R34 (JOHN ROSS PARKWAY), TURN LEFT WEST CENTRAL ARTERIAL CARRY STRAIGHT INTO BULLION BOULEVARD, THEN TURN LEFT INTO TAXI CITY RANK RICHARDSBAY, RETURN ALONG THE SAME ROUTE.

12.3 2207YW2207XJ00050654 - ESIKHAWINI TO EMPANGENI LOT63

DEPART ESIKHAWINI RANK, TURN LEFT INTO MTHOMBONI ROAD, STRAIGHT INTO DI567, TURN RIGHT INTO N2, LEFT INTO R34 (JOHN ROSS PARKWAY), STRAIGHT INTO MAIN ROAD, OFF LOADING AT SPEEDY, TURN LEFT INTO PRESIDENT SWART AVENUE, OFF LOADING AT CENTRAL PARK, TOTAL GARAGE, TURN RIGHT INTO MAXWELL STREET, THEN LEFT INTO LOT63 TAXI RANK EMPANGENI AND RETURN ALONG THE SAME ROUTE.

2207YW2207W300050648 - ESIKHAWINI TO RICHARDS BAY VIA ALTON 12.4

2. DEPART ESIKHAWINI RANK, LEFT INTO MTHOMBONI ROAD, RIGHT INTO MDLEBE MPUMA (EAST), INTO MELONI (P106), CARRY ON STRAIGHT DOWN THE B10 (P106), PAST MADLANKALA, TURN RIGHT INTO R34 (JOHN ROSS PARKWAY), TURN RIGHT INTO ALUMINA ALLEE,100 METRES AWAY FROM THE ROAD, OFF LOADING AT BUS STOP (MARINGINI), RETURN. STRAIGHT ACROSS ALUMINA ALLEE, OFF LOADING AT AMALGAMATED, ENGINE GARAGE, IKHWEZI DEPORT BELL, SHELL GARAGE, ZOBF, DOLLAR DRIVE, TURN RIGHT AND LEFT INTO BULLION BOULEVARD AND TURN LEFT INTO TAXI RANK RICHARDSBAY, AND RETURN ALONG THE SAME

12.5 2207YW2207XJ00050650 - ESIKHAWINI TO EMPANGENI RAIL

DEPART ESIKHAWINI RANK, TURN LEFT INTO MTHOMBONI ROAD, CARRY STRAIGHT INTO D1567, TURN RIGHT INTO N2 (FREEWAY), TURN LEFT INTO R34 (JOHN ROSS PARKWAY), STRAIGHT INTO TANNER ROAD, OFF LOADING AT KENTUCKY, POST OFFICE, EMRICMOTORS AND TURN LEFT INTO B RANK, OFF LOADING THEN TURN INTO MAIN ROAD, TURN LEFT AND RIGHT GRANTHAM HIGHWAY, BACK INTO R34, TURN RIGHT INTO MAXWELL STREET, THEN LEFT INTO LOTS TAXI RANK, TURN RIGHT INTO BY (NGOYA KOADS) STRAIGHT TO EMPANGNI CIRCLE, LEFT INTO TANNER ROAD, THEN RIGHT INTO B-RANK, TURN RIGHT INTO TANNER ROAD, TURN LEFT INTO R34, RIGHT INTO

MAXWELL STREET, LEFT INTO LOT63, TAXI RANK EMPANGENI AND RETURN ALONG THE SAME ROUTE.

2207YW2207XJ00050657 - ESIKHAWINI (PORT DUNFORD) TO EMPANGENI

DEPART ESIKHAWINI RANK TO PORT DUNFORD, ALONG 1537 TO KWAMOLI TEA ROOM AND TURN BACK ALONG 1537, TURN LEFT INTO D1597, STRAIGHT TO MASONGO X ROADS, TURN LEFT INTO MDLEBE MPUMA, RIGHT INTO MELONI (P106), CARRY STRAIGHT DOWNTHE B10 (P106), PAST MADLANKAL, TURN LEFT INTO TANNER ROAD, OFFLOADING AT KENTUCKY, POST OFFICE, EMRIC MOTORS, LEFT INTO B-RANK, BACK INTO MAIN ROAD, LEFT AND RIGHT INTO GRANTAM HIGHWAY, TURN RIGHT INTO MAXWELL STREET, THEN LEFT INTO LOT 63 TAXI RANK EMPANGNI, AND RETURN ALONG THE SAME ROUTE.

12.7 2207YW21004R10050659 - ESIKHAWINI TO DURBAN

> DEPART ESIKHAWINI RANK, CARRY STRAIGHT INTO D1567, TURN LEFT INTO N2 FREEWAY, CARRY ON STRAIGHT AND TURN RIGHT INTO ARGYLE ROAD, TURN LEFT INTO UMGENI ROAD, TURN RIGHT INTO LEOPOLD STREET, OFF LOADING AT DURBAN STATION, CARRY STRAIGHT TO MARKET STREET, OFF LOADING AT BEREA NEW MARKET DURBAN, RETURN ALONG THE SAME ROUTE.



LGKZNG09-2022-JUN

REGION: ALL

12.8

2207YW2207YW00050661 - 1.PASSENGERS MAY BE PICKED UP AND/OR SET DOWN ONLY AT DESIGNATED TAXI RANK OR TAXI STOP, WHICH SHALL EXCLUDE BUS STOPS.

2.ENTRY OR RANKING ON PRIVATE PROPERTY IS NOT PERMITTED WITHOUT WRITTEN PERMISSION OF THE LANDLORD, A COPY OF WHICH MUST BE SUPPLIED TO THE BOARD.

3.WITHOUT HAVING ENTERED INTO AN AGREEMENT WITH OTHER OPERATORS

3.WITHOUT HAVING ENTERED INTO AN AGREEMENT WITH OTHER OPERATORS ON A COMMON ROUTE, AS CONTEMPLATED BY SECTION88(2)(B) OF ACT 22 OF 2000, THE PICKING UP OR SETTING DOWN OF PASSENGERS ON SUCH ROUTE IS NOT PERMITTED. A COPY OF SUCH AGREEMENT MUST BE SUPPLIED TO THE BOARD.

4.AT RANKS, WHETHER ON – STREET OR OFF – STREET, ONLY THE TAXIS THAT CAN BE ACCOMODATED IN THE DEMARCATED AREA MAY OCCUPY THE RANK, EXCESS VEHICLES MUST HOLD ELSEWHERE AT DESIGNATED HOLDING AREAS.

5.RANK PERMITS OR LETTERS OF AUTHORITY MUST BE PRODUCED IN RESPECT OF ALL RANKS IN MUNICIPAL AREAS. IN PARTICUL AR MAJOR

RESPECT OF ALL RANKS IN MUNICIPAL AREAS, IN PARTICULAR MAJOR TOWNS AND CITIES AND IN PARTICULAR INTER-PROVINCIAL DESTINATIONS.

DESTINATIONS.

6. THE ALLOCATION OF ANY ROUTE OR PORTION OF A ROUTE IS SUBJECT TO THE CONDITION THAT IT HAS BEEN APPROVED AND ALLOCATED IN GOOD FAITH AND THAT SUCH ROUTE WILL BE INVALID SHOULD IT TRANSPIRE THAT THE ROUTE OR PORTION THEREOF WILL, OR HAS CAUSED CONFLICT DUE TO IT HAVING BEEN APPROVED BASED ON INCORRECT OR FALSE INFORMATION SUPPLIED TO THE BOARD OR AS A RESULT OF AN ERROR. IN SUCH INSTANCE THE OPERATING LICENCE MUST BE RETURNED TO THE BOARD FOR CORRECTION.

7.THE VEHICLE MUST BE COVERED BY MOTOR VEHICLE INSURANCE AS WELL AS PERSONAL LIABILITY INSURANCE

AS PERSONAL LIABILITY INSURANCE



LGKZNG09-2022-JUN

REGION: ALL

Application Number: APP0140654

Applicant: ☐ MATSOFELA TRADING AND PROJECTS ID NO. 2012/050643/07
Association: NOT AVAILABLE 3)

Existing Licence Holder: NOT APPLICABLE **ID NO.** NOT APPLICABLE 5)

Type of application: NEW OPERATING LICENCE

11) Region: UTHUKELA

Vehicle Type: BUS

Gazette Number: LGKZNG09-2022-JUN

Applicant Address: P.O BOX 152 UTRECHT 4)

2)

Existing Licence Holder Address: NOT APPLICABLE 6)

Operating Licence Number: NOTAVAILABLE 8)

1 X 36+ (SEATED) + 0 (STANDING) 10)

12.1 KZPRERC2868619 - NO.08 HUGO STREET, UTRECHT TO PRE-ARRANGED PICK-UP POINTS WITHIN THE PROVINCE OF KWAZULU NATAL AND RETURN.



LGKZNG09-2022-JUN

REGION: ALL

Application Number: APP0140656

Applicant: □ UBHEKABONKE ID NO. 2019/017022/07 Association: NOT AVAILABLE 3)

Existing Licence Holder: NOT APPLICABLE **ID NO.** NOT APPLICABLE 5)

Type of application: NEW OPERATING LICENCE

Vehicle Type: BUS

12.1

11) Region: UTHUKELA

Gazette Number: LGKZNG09-2022-JUN 2)

Applicant Address: P.O BOX 495 UTRECHT 4)

Existing Licence Holder Address: NOT APPLICABLE 6)

Operating Licence Number: NOTAVAILABLE 8)

1 X 36+ (SEATED) + 0 (STANDING) 10)

KZPRERC2868619 - NO.08 HUGO STREET, UTRECHT TO PRE-ARRANGED PICK-UP POINTS WITHIN THE PROVINCE OF KWAZULU NATAL AND RETURN.

3)



GAZETTE

LGKZNG09-2022-JUN

REGION: ALL

Applicant: DZ GCABA

ID NO. 6306235643082 Association: ZAMUKUKHANYA TAXI OWNERS ASSOCIATION

Existing Licence Holder: NOT APPLICABLE **ID NO.** NOT APPLICABLE 5)

Type of application: NEW OPERATING LICENCE 7)

Vehicle Type: MINIBUS TAXI 9)

Region: UGU-OGWINI 11)

Gazette Number: LGKZNG09-2022-JUN 2)

Applicant Address: 4) P O BOX 2141 PORT SHEPSTONE

Existing Licence Holder Address: NOT APPLICABLE 6)

Operating Licence Number: LKNKZN0110425 8)

1 X 9-16 (SEATED) + 0 (STANDING) 10)

22067A22067A00051981 - PORT SHEPSTONE TO MBOTSHE 12.1

FROM PORT SHEPSTONE APPROVED TAXI RANK INTO RYDER STREET TURN RIGHT INTO PORT SHEPSTONE OLD MAIN ROAD CR107 AND PROCEED TO MBOTSHE AREA. OFF LOAD AND RETURN ALONG FORWARD ROUTE IN REVERSE.

12.2 22067A22067A00051983 - PORT SHEPSTONE TO MGANKA

> FROM PORT SHEPSTONE APPROVED TAXI RANK INTO RYDER STREET TURN RIGHT INTO PORT SHEPSTONE OLD MAIN ROAD CR107 PROCEED ALONG R107 AND PASS BHOBHOYI TURN LEFT INTO D1014 AND PROCEED TO MGANKA. OFF LOAD, LOAD AND RETURN ALONG FORWARD ROUTE IN REVERSE.



LGKZNG09-2022-JUN

REGION: ALL

Application Number: APP0140677

Applicant: SP MKHONDWANA ID NO. 8207255494083
Association: NOT AVAILABLE

Existing Licence Holder: NOT APPLICABLE **ID NO.** NOT APPLICABLE 5)

Type of application: NEW OPERATING LICENCE

Vehicle Type: BUS

3)

11) Region: UGU-OGWINI

Gazette Number: LGKZNG09-2022-JUN 2)

Applicant Address: P.O BOX182 HARDING 4)

Existing Licence Holder Address: NOT APPLICABLE 6)

Operating Licence Number: NOTAVAILABLE 8)

1 X 34 (SEATED) + 0 (STANDING) 10)

KZPRERC2868815 - FROM MADWALENI AREA IN HARDING TO PRE-ARRANGED PICK-UP POINTS WITHIN THE PROVINCE OF KWAZULU NATAL AND FRON SUCH POINT TO POINTS WITHIN THE RSA AND RETURN. 12.1

3)



GAZETTE

LGKZNG09-2022-JUN

REGION: ALL

Application Number: APP0140694

Applicant: JMP KHUMALO ID NO. 5507295566086

Association: MADADENI TAXI OWNERS ASSOCIATION

Existing Licence Holder: NOT APPLICABLE **ID NO.** NOT APPLICABLE

Type of application: NEW OPERATING LICENCE 7)

Vehicle Type: MINIBUS 9)

Region: AMAJUBA 11)

Gazette Number: LGKZNG09-2022-JUN

4) **Applicant Address:** O. BOX 141182 MADADENI NEWCASTLE KWA-ZULU NATAL

2951

2)

Existing Licence Holder Address: 6) NOT APPLICABLE

Operating Licence Number: LGKZN0103000363 8)

1 X 15 (SEATED) + 0 (STANDING) 10)

12.1

2202BR2202BR00047653 - KWAHOFINA ECANAN SECTION TO MADADENI TOWNSHIP
FROM KWAHOFINA CANAN SECTION NEW SETTLEMENT HOUSING AND THE RIVERSIDE PROCEED STRAIGHT ON ROAD BETWEEN SECTION3 AND
RIVERSIDE HOUSING AT FOUR WAY STOP PROCEED STRAIGHT VIA METHODIST CHURCH VIA SECTION1 CLINIC AND TAXI RANK, TURN RIGHT AT
SECTION 1 RANK PROCEED STRAIGHT TURN LEFT AT KWAMAVUSO CORNER HOUSE PROCEED STRAIGHT TURN LEFT AT LUTHERAN CHURCH
PROCEED STRAIGHT TURN RIGHT AT EMBONGOLWENI CHURCH, VIA BP GARAGE VIA AMAJUBA DISTRICT OFFICE IRHWEZI SECTION AND VIA SAPS
STATION MADADENI AT ROBOT TURN RIGHT TO INGAGANE INTERSECTION, TURN RIGHT AT THE ROBOT CROSSING INGAGANE RIVER VIA MATUKUSA
NEW TOWNSHIP AT KEYWAY MOTORS (MASTUKUSA) ROBOT PROCEED STRAIGHT VIA RAILWAY STATION KARBOCHEM, TURN LEFT ENTER ROAD NI
AND TURN RIGHT INTO ALLEN STREET TO NEWCASTLE, VIA ARBOR PARK TOWN HOUSES, PROCEED ON ALLEN STREET ENTER NEWCASTLE, TURN
LEFT AT KIRKLAND STREET, TURN RIGHT AT VOORTREKKER STREET PROCEED STRAIGHT ACROSS TERMINUS STREET TAXI RANK RETURN WITH
SAME ROUTE TO MADADENI TOWNSHIP. TURN RIGHT AT KEYWAY MOTORS ROBOT INTO ALBERT WESSWLS ROAD VIA EMABHODINI(NEWCASLE
TEXTILE INDUSTRIES AND HEAVY ENGINEERING INDUSTRY), PROCEED STRAIGHT ENGEN GARAGE VIA FOUR WAY STOP PROCEED STRAIGHT, TURN
RIGHT AT ROBOT VIA KARDBRO TESTING STATION, TURN RIGHT ENTER HARDWICK STREET, TURN LEFT AT KIRKLANDS
STREET TRAIGHT, TURN RIGHT AT BP GARAGE AND BRADROWS FURTHERS, INTO ALLEN STREET PROCEED STRAIGHT, TURN LEFT AT KIRKLANDS
STREET, TURN RIGHT INTO VOORTRKKER STREET PROCEED STRAIGHT ACROSS TERMINUS STREET FROCEED STRAIGHT, TURN LEFT AT KIRKLANDS
STREET, TURN RIGHT INTO VOORTRKKER STREET PROCEED STRAIGHT ACROSS TERMINUS STREET FROCEED STRAIGHT, TURN LEFT AT KIRKLANDS
STREET, TURN RIGHT INTO VOORTRKKER STREET PROCEED STRAIGHT ACROSS TERMINUS STREET ENTER NEWCASTLE APPROVED TAXI RANK
RETURN WITH SAME ROUTE TO MADADENI TOWNSHIP. RETURN WITH SAME ROUTE TO MADADENI TOWNSHIP.

RETURN WITH SAME ROUTE TO MADADENI (KWABESTER) TO NEWCASTLE
FROM KWABESTER (TURN OFF TO ISCOR), VIA HOSTEL, VIA EGESINI, RIGHT AT ROAD INTERSECTION, RIGHT AT ZENZELE T-JUNCTION (BETWEEN
AND 5), VIA WALL TO WALL SHOP, VIA SURGERY, VIA EZINCWADINI, VIA MAZIBUYE TESTING STATION, LEFT OF RIGHT VIA AMAJUBA COLLEGE, VIA
MAGISTRATES OFFICE, VIA POLICE STATION, TURN RIGHT AT INGAGANE INTERSECTION AND ROBOT. AT KEYWAY MOORS PROCEED STRAIGHT VIA
RAILWAY STATION, VIA KARBOCHEM, TURN LEFT OR ENTER N1 ROAD, TURN RIGHT AT ALLEN STREET, VIA ARBOR PARK, POLICE
STATIONNEWCASTLE HIGH SCHOOL, TURN LEFT AT KIRKLAND STREET, TURN RIGHT AT VOORTREKKER STREET PROCEED ACROSS TERMINUS
STREET ENTER APPROVED NEWCASTLE TAXI RANK. RETURN WITH SAME ROUTE TO MADADENI TOWNSHIP OR FROM BESTER STOP T-DISJUNCTION
(ISCOR PTY LTD), TURN OFF. TURN LEFT AT EMATSHENI AMHLOPHE PROCEED STRAIGHT VIA OLD KZT DEPOT, VIA WORLD OF PRAISE CHURCH, TURN
RIGHT AT T-JUNCTION, TURN LEFT AT ROBOT BEER WHOLESALE, ENTER ROAD BETWEEN SECTION? EAST AND SECTION 5 WEST, TURN RIGHT
PROCEED ON ROAD, VIA SECTION 5, AMAJUBA COLLEGE, MAGISTRATES OFFICE AND POLICE STATION PROCEED TO INGAGANE T-JUNCTION, TURN
LIEFT ENTER ROAD 11 AND TURN RIGHT INTO ALLEN STREET TO NEWCASTLE. VIA ARBOR PARK TOWN HOUSES, PROCEED ON ALLEN STREET ENTER
NEWCASTLE, TURN LEFT AT KIRKLAND STREET, TURN RIGHT AT VOORTREKKER STREET PROCEED ACROSS TERMINUS STREET ENTER
NEWCASTLE, TURN LEFT AT KIRKLAND STREET, TURN RIGHT AT VOORTREKKER STREET PROCEED ACROSS TERMINUS STREET ENTER APPROVED
NEWCASTLE, TURN LEFT AT KIRKLAND STREET, TURN RIGHT AT VOORTREKKER STREET PROCEED ACROSS TERMINUS STREET ENTER APPROVED
NEWCASTLE, TURN LEFT AT KIRKLAND STREET. TO MEWCASTLE. VIA ARBOR PARK TOWN HOUSES, PROCEED ON ALLEN STREET ENTER
NEWCASTLE, TURN LEFT AT KIRKLAND STREET. TO MEWCASTLE. VIA ARBOR PARK TOWN HOUSES, PROCEED ON ALLEN STREET ENTER
NEWCASTLE, TAXI RANK. RETURN WITH SAME ROUTE TO MADADENI TOWNSHIP.

12.3

2202BR2100F500057617 - MADADENI (KWANYEMBE) TO NEWCASTLE
FROM N SECTION TAXI RANK KWANYEMBE, TURN RIGHT ENTER P SECTION ENTER ROAD FROM PI STOP, VIA POST BOX, TURN LEFT AT STAFFORD
CLINIC OR RIGHT. TURN RIGHT ENTER M SECTION. TURN RIGHT AT ROAD INTERSECTION VIA DEDANGIFUNDE HIGH SCHOOL, TURN LEFT MUZIKAYISE
JUNIOR PRIMARY, TURN RIGHT ENTER L SECTION STRAIGHT TURN LEFT ON ROAD BETWEEN SECTIONS AND SECTION & TO MADADENI BREWERY VIA
VIRGINIA SUPERMARKET, VIA MADADENI LIGHT INDUSTRIES, VIA BINDA HARDWARE MOYOMUHLE TAXI RANK AND COMMUNITY CENTRE. AT ROBOT
TURN RIGHT ENTER MAIN ROAD P483 FROM NEWCASTLE TO OSIZWENI, BUFFALO FLATS AND UTRECHT TO NEWCASTLE AT INGAGANE ROBOT
CROSS-OVER INGAGANE RIVER TURN LEFT AT KEYWAY MOTORS ROBOT INTO ASIPHEPHE ROAD ENTER ALBERT WESSELS ROAD. VIA LIGHT AND
TEXTILE INDUSTRIES EMABHODINI TO NEWCASTLE VIA PROTECTION SERVICE TURN RIGHT ALLEN STREET PROCEED TURN LEFT AT KIRKLAND STREET, TURN RIGHT AT VOORTREKKER STREET PROCEED ACROSS TERMINUS STREET, ENTER APPROVED NEWCASTLE TAXI RANK. RETURN WITH SAME ROUTE TO MADADAENI TOWNSHIP.

2202BR2100F500057618 - MADADENI TO NEWCASTLE

22/02/87/21/UF-30/US-5/18 - MADADENI TO NEWCASTLE
FROM R-SECTION TAXI RANK R826 HOUSE RIGHT, ENTER ROAD BETWEEN R-SECTION AND SECTION6, TURN LEFT RASTA PAZZA SHOP, STRAIGHT, VIJ
ZENZELE SHOPPING COMPLEX, VIA MADADENI HOSPITAL, TURN RIGHT AT INTERSECTION, VIA CRIPPLE CENTRE AND VIA CIRCUIT OFFICE, VIA
AMAJUBA TECHNOLOGY CENTRE, TURN LEFT ENTER SECTION 2, VIA AMAJUBA COLLEGE, VIA MAGISTRATES OFFICES AND MADADENI POLICE
SERVICE, TURN LEFT AT INGAGANE INTERSECTION ROBOT ROAD483, VIA MATUKUSA NEW SETTLEMENT, AT AMATUKUSA ROBOT, TURN RIGHT INTO
ASIPHEPHE ROAD, PROCEED STRAIGHT ENTER ALBERT WESSELS ROAD, VIA EMABHODINI TEXTILE AND LIGHT INDUSTRIES.
ALTERNATIVE ROUTE

ALTERNATIVE ROUTE
FROM EGESINI SECTION 7 R VIA KHULAKAHLE CRÈCHE, VIA MCEBOWOLWAZI PRIMARY SCHOOL, TURN RIGHT AT MCEBOWOLWAZI PRIMARY SCHOOL,
TURN LEFT AT L POST OFFICE BOX, TURN LEFT AT HOUSE 597, TURN RIGHT AT MAZULU HIGH SCHOOL, TURN LEFT AT ZENZELE SUPERMARKET, VIA
MADADENI HOSPITAL, TURN RIGHT AT ROAD INTERSECTION, VIA CRIPPLE CENTRE, VIA EDUCATION CIRCUIT OFFICE, VIA AMAJUBA TECHNOLOGY,
TURN LEFT, ENTER SECTION 2 ROAD, VIA AMAJUBA COLLEGE, VIA MAGISTRATES OFFICE AND SAPS STATION, PROCEED STRAIGHT, VIA IKHWEZI
STATION, TURN RIGHT AT ASIPHEPHE ROAD, ENTER ALBERT WESSELS ROAD, VIA AMABHODINI PROCEED STRAIGHT, VIA PROTECTION SERVICES,
TURN RIGHT, ENTER ALLEN STREET, PROCEED STRAIGHT, TURN LEFT AT KIRKLAND STREET, TURN RIGHT AT VOORTREKKER STREET, PROCEED
ACROSS TERMINAL STREET, ENTER NEWCASTLE APPROVED TAXI RANK AND RETURN WITH SAME ROUTE TO MADADENI SECTION.

2202BR2100F500057619 - MADADENI (LISTER FARM) TO NEWCASTLE

2202BR2100F500057619 - MADADENI (LISTER FARM) TO NEWCASTLE
LISTER FARM/SIZANANI SCHOOL GRAVEL ROAD, VIA SIZAMOKUHLE PRIMARY, VIA FAMILY PACK STORE, TURN RIGHT STRAIGHT, ACROSS THE THEKU
RIVER/BUTHELEZI SHOP 1087, VIA HLONIPHANI REST ON THE RIGHT, ENTER P1 SECTION (MTN ARIAL) BUHLEBOMSHADO SHOP, TURN LEFT AT
MKHULUKHULU STORE, TURN RIGHT AT KUSAKUSA/SOMETHING XM SECTION, VIA EYAKHO COMPLEX GO STRAIGHT VIA EKUPHAKAMENI STORE,
TURN LEFT AT LOKOTHWAYO BRICK BLOCKS, TURN RIGHT AT EKHAMDUZE LIQUOR STORE L SECTION, VIA MADODA BUTCHERY AND CAFÉ
ENTERPRISE, TURN RIGHT AT MADADENI BREWERY VIA VIRGINIA SUPERMARKET, VIA MADADENI LIGHT TEXTILE INDUSTRIES, VIA BINDA BUILDING
MATERIAL SUPPLY STORE, STRAIGHT MOYOMUHLE TAXI RANK VIA COMMUNITY CENTRE. AT ROBOT TURN RIGHT ENTER MAIN ROAD FROM
NEWCASTLE TO OSIZWENI UTRECHT: STRAIGHT ACROSS INGAGANE RIVER ROBOT TO THE NEXT ROBOT VIA KEYWAY MOTORS, RETURN RIGHT TO
ALBERT WESSELS DRIVE OR STRAIGHT, VIA RAILWAY STATION KARBOCHEM OFF-RAMP, TURN LEFT ENTER MI ABOUT 1 KILOMETER DRIVE TURN
RIGHT INTO ALLEN STREET, VIA ARBOR PARK STRAIGHT INTO TOWN (ALLEN STREET) TURN LEFT AT KIRKLAND STREET, TURN RIGHT AND DRIVE
ACROSS STREET ENTER APPROVED NEWCASTLE TAXI RANK.

2202BR2202BR00057631 - MADADENI TO ALL SECTIONS FROM MADADENI SHOPRITE SHOPPING CENTRE TO ALL SECTIONS WITHIN MADADENI TOWNSHIP. PICK AND DROP TO AND FROM AND TURN TO MADADENI SHOPRITE SHOPPING CENTRE

This gazette is also available free online at www.gpwonline.co.za



LGKZNG09-2022-JUN

REGION: ALL

2202BQ2100F500057632 - NEWCASTLE TAXI RANK TO NEWCASTLE TOWNLANDS
FROM TAXI RANK INTO TERMINUS STREET TURN LEFT AT VOORTREKKER STREET TURN LEFT INTO KIRKLAND STREET, TURN LEFT INTO ALLEN
STREET, PROCEED STRAIGHT TURN RIGHT AT DRAKENSBURG DRIVE PROCEED STRAIGHT, VIA MONTE VISTA, TURN LEFT INTO AQUAMARINE DRIVE,
TURN RIGHT INTO AMETHYST ROAD PROCEED STRAIGHT TURN RIGHT AT DRAKENSBURG DRIVE, TURN LEFT INTO VICTORIA ROAD PROCEED
STRAIGHT VIA AMAJUBA LODGE, CHECKERS SHOPPING CENTRE, TURN RIGHT AT ROBOT INTO ALLEN STREET PICK AND DROP TO AND FROM.
RETURN WITH SAME ROUTE TO NEWCASTLE TAXI RANK. 12.7

12.8 2100F52202BQ00057662 - NEWCASTLE TO NORMANDEEN

FROM NEWCASTLE TAXI RANK EXIT WITH TERMINUS STREET TURN LEFT WITH SUTHERLAND STREET TURN RIGHT WITH SCOTT STREET TO LENNOXTON WITH ROAD P39 TO NORMANDIEN PICK AND DROP RETURNING USING SAME ROUTE.

12.9

2202BR2100F500057612 - MADADENI (LIBRARY) TO NEWCASTLE
FROM MADADENI LIBRARY AND COMMUNITY HALL, TURN LEFT INTO BEER WHOLESALE, TURN RIGHT AT ROBOT, AND PROCEED TO AMAJUBA
COLLEGE, MAGISTRATE OFFICE. OR FROM MADADENI LIBRARY, TURN RIGHT TO ROAD INTERSECTION BETWEEN SECTION2 AND 3, TURN LEFT TO
KWASBALI TAVERN (BETWEEN2 AND 3), TURN LEFT METHODIST CHURCH, PROCEED TO SECTION 1 CLINIC, KHUZANI SHOPPING CENTRE, PROCEED
STRAIGHT TO BP GARAGE, AMAJUBA DISTRICT MUNICIPALITY OFFICE, IKHWEZI SECTION/POLICE STATION, TURN RIGHT AT ROBOT, TURN RIGHT TO
INGAGANE ROAD INTERSECTION. TURN RIGHT AT THE ROBOT CROSSING INGAGANE RIVER TO MATUKUSA NEW TOWNSHIP AT KEYWAY MOTORS (MATUKUSA) ROBOT PROCEED STRAIGHT TO RAILWAY STATION KARBOCHEN. TURN LEFT ENTER ROAD N1 AND RIGHT INTO ALLEN STREET TO NEWCASTLE INTO ARBOR PARK TOWN HOUSES, PROCEED ON ALLEN STREET ENTER NEWCASTLE. TURN LEFT AT KIRKLAND STREET, TURN RIGHT A VOORTREKKER STREET PROCEED ACROSS TERMINUS STREET ENTER APPROVED NEWCASTLE TAXI RANK. RETURN WITH THE SAME ROUTE TO MADADENI TOWNSHIP

12.10

2202BR2100F500057613 - MADADENI (HIGH SCHOOL) TO NEWCASTLE
FROM MADADENI HIGH SCHOOL, TURN RIGHT AT EMATSHENI AMHLOPHE TO ENYOKENI SECTION3, TURN LEFT VODACOM CONTAINERS TO
BHEKUKUPHIWA RESTAURANT, LEFT AT EHASHINI STOP TO ST JOHN CHURCH, TURN RIGHT TOWARDS SHOPRITE CENTRE, RIGHT AT CLINIC NØ, TO
BHEKUKUPHIWA RESTAURANT, LEFT AT BETAHODIST CHURCH, TO CLINIC NOI AT SECTION 1 TO SECTION1, TURN LEFT AT BY BARAGE, TO AMAJUBA
MUNICIPALITY OFFICE, INTO IKHWEZI SECTION, TO MADADENI POLICE STATION, TURN RIGHT AT ROBOT, RIGHT AT INGAGANE INTERSECTION ROBOT
ENTER ROAD 0483 FROM UTRECHT, OSIZWENI TO NEWCASTLE, TURN RIGHT AT KEYWAY MOTORS TO EMABHODI, PROTECTION SERVICE TURN
ENTER RIGHT ALLEN STREET AT KEYWAY MOTORS PROCEED STRAIGHT, INTO RAILWAY STATION, KARBOCHEM OFF-RAMP TURN LEFT ENTER 1N,
TURN RIGHT AT ALLEN STREET TO NEWCASTLE, PROCEED ON ALLEN STREET, TURN LEFT AT KIRKLAND STREET, TURN RIGHT AT VOORTREKKER STREET, PROCEED ACROSS TERMINUS STREET ENTER APPROVED NEWCASTLE TAXI RANK. RETURN WITH SAME ROUTE TO MADADENI TOWNSHIP

SALTENVALE, NOTE

STARTING POINT SAME AS ABOVE BUT AT KEYWAY MOTORS PROCEED STRAIGHT, TO RAILWAY STATION, TO KARBOCHEM OFF-RAMP, TURN LEFT
ENTER N11, TURN RIGHT AT ALLEN STREET TO NEWCASTLE, PROCEED STRAIGHT INTO ARBOR PARK SUBURBS PROCEED ALONG TERMINUS STREET
ENTER NEWCASTLE APPROVED TAXI RANK. RETURN SAME ROUTE TO MADADENI TOWNSHIP.

12.11

2202BR2100F500057615 - MADADENI TO NEWCASTLE (TEXTILE INDUSTRY)
2202BR2100F500057615 - MADADENI TO NEWCASTLE (TEXTILE INDUSTRY)
FROM ZENZELE SHOPPING CENTRE, TURN RIGHT AT MADADENI HOSPITAL, TURN LEFT AT THOKOZA SHOPPING CENTRE, TURN RIGHT AT SCHOOL
FOR DEAF, TURN LEFT CLINIC NO.5, SECTIONS, VIA NTOBEKO L. P. SCHOOL, TURN LEFT OR RIGHT AMAJUBA COLLEGE, VIA MAGISTRATE OFFICE, VIA
POLICE STATION, TURN RIGHT TO INGAGANE INTERSECTION, TURN RIGHT AT THE ROBOT CROSSING INGAGANE RIVER, VIA MATUKUSA NEW
TOWNSHIP. AT KEWAY MOTORS (MATUKUSA) ROBOT TURN RIGHT AT INTERSECTION BETWEENS AND 2 TOWARDS BEER WHOLESALE, TURN LEFT AT
ROBOT, PROCEED. TURN LEFT AT CLINIC3 SECTION 3 VIA KWASIBALI TAVERN, TURN LEFT AT METHODIST, VIA SECTION I, VIA AMAJUBA DISTRICT
OFFICE, VIA KHUZANI SHOPPING CENTER, LEFT AT BP GARAGE, VIA MAGISTRATE VIA AMAJUBA DISTRICT, VIA IKHWEZI SECTION, TURN RIGHT AT
MADADENI POLICE STATION ROBOT, PROCEED STRAIGHT TURN RIGHT INTO 783 ROAD TO MATUKUSA NEW SETTLEMENT (PICK AND DROP)
PROCEED STRAIGHT, TURN AT KEWAY MOTORS INTO ASIPHEPHE ROAD PROCEED STRAIGHT ENTER ALBERT WESSELS DRIVE TO NEWCASTLE
TEXTILE INDUSTRIES OFFLOAD AND LOAD ALL AROUND TEXTILE INDUSTRIES OFFLOAD ROAD LAD AND LOAD ALL AROUND TEXTILE INDUSTRIES OFFLOAD AND LOAD ALL AROUND TEXTILE INDUSTRIES OFFLOAD MADADENI APPROVED TAXI RANK.
PROCEED TURN LEFT AT CLINIC3 SECTION 3 VIA KWASBALI TAVERN, LEFT AT METHODIST, VIA SECTION, VIA AMAJUBA DISTRICT OFFICE, VIA
KHUZANI SHOPPING CENTER, LEFT AT BP GARAGE VIA MAGISTRATES OFFICE VIA AMAJUBA DISTRICT VIA IKHWEZI SECTION, RIGHT AT MADADENI
POLICE STATION ROBOT. PROCEED TO NEWCASTLE OR RETURN WITH SAME ROUTE TO DEFECE TAXI RANK. POLICE STATION ROBOT, PROCEED TO NEWCASTLE OR RETURN WITH SAME ROUTE TO APPROVED CHECKERS TAXI RANK

2202BR2100F500057616 - MADADENI (KWAMSIMANGO) TO NEWCASTLE

2202BR2100F500057616 - MADADENI (KWAMSIMANGO) TO NEWCASTLE FROM BREWERY (SORGHUM BEER) TOWN MILES TAVERN (KWAMSIMANGO), TURN LEFT AT BREWERY, VIA ITHALA INDUSTRIAL SITE AT SECTION, FROM BREWERY (SORGHUM BEER) TOWN MILES TAVERN (KWAMSIMANGO), TURN LEFT AT BREWERY, VIA ITHALA INDUSTRIAL SITE AT SECTION, TURN RIGHT AT KWADLAMINI CORNER HOUSE BETWEEN HOSPITAL AND SECTIONS, PROCEED STRAIGHT, TURN LEFT ZENZELE SHOPPING CENTER AT SECTIONS, PROCEED BETWEEN SECTIONS AND MADADENI HOSPITAL. TURN RIGHT AT ROAD INTERSECTION SHORT HOMES. VIA CRIPPLE CENTRE VIA EDUCATION (OFFICE IRCUIT OFFICE) ROAD BETWEEN SECTIONS OPENING VELD, VIA AMAJUBA TECHNOLOGY CENTRE, LEFT ENTER ROAD FROM OLD KZT DEPOT, BEER WHOLESALER, VIA AMAJUBA COLLEGE, VIA MAGISTRATE OFFICE PROCEED STRAIGHT TO INGAGANE RIVER, VIA MATUKUSA NEW TOWNSHIP. AT KEWAY MOTORS (MATUKUSA) ROBOT PROCEED STRAIGHT VIA RAILWAY STATION, KARBOCHEM, TURN LEFT ENTER ROAD N1 AND RETURN RIGHT INTO ALLEN STREET TO NEWCASTLE, VIA ARBOR PARK TOWN HOUSES, PROCEED ON ALLEN STREET ENTER NEWCASTLE, TURN LEFT AT KIRKLAND STREET, TURN RIGHT AT VOORTREKKER STREET, PROCEED ACROSS TERMINUS ENTER APPROVED NEWCASTLE TAXI RANK. RETURN WITH SAME ROUTE TO MADADENI TOWNSHIP.

12.13 2202BR2202BR00057620 - MADADENI (JOBSTOWN / EMASONDEZA) TO MADADENI

FROM KWADANISA STOP JOBSTOWN, TURN RIGHT ON ROAD D1335, VIA ZUKA TRUST FARM, TURN LEFT JOBSTOWN SCHOOL AND ISIKHALISEZWE S. FROM KWADANISA STOP JOBSTOWN, TURN RIGHT ON ROAD DI335, VIA ZUKA TRUST FARM, TURN LEFT JOBSTOWN SCHOOL AND ISIKHALISEZWE S. PRIMARY SCHOOL, PROCEED ACROSS THEKU RIVIA MASKRAAL PROCEED STRAIGHT, ENTER SECTION MADADENI, TURN RIGHT AT ISCOR HOSTEL, VIA ISCOR HOSTEL (INGQAYI HOSTEL) PROCEED STRAIGHT TURN LEFT AT EMATSHENI AMHLOPHE, TURN RIGHT AT CORNER HOUSE KWAMDLALOSE PROCEED STRAIGHT TURN LEFT SHOPRITE CHECKERS ENTER CHECKERS APPROVED TAXI RANK OFF-LOAD AND RETURN WITH SAME ROUTE TO MASONDEZA. ALTERNAIVE ROUTE FROM KWAMDLALOSE CORNER HOUSE PROCEED STRAIGHT VIA CHECKERS SHOPPING CENTER, VIA SECTIONS CLINIC, TURN RIGHT AT ROAD INTERSECTION PROCEED STRAIGHT VIA KWASIBALI TURN LEFT AT METHODIST CHURCH PROCEED STRAIGHT VIA SECTION 1 TAXI RANK VIA EKHUZANI, VIA EMBONGOLWENI, VIA BP GARAGE, VIA IKHWEZI SECTION, VIA MADADENI POLICE STATION AT THE ROBOT TURN LEFT PROCEED STRAIGHT ENTER MAGISTRATE AND WELFARE OFFICE PARKING AND LOAD / OFFLOAD. RETURN THE SAME ROUTE TO MADADERII CHECKERS



GAZETTE LGKZNG09-2022-JUN

REGION: ALL

2202BR2202BR00057621 - MADADENI TO MADADENI (SIBHASHA KILBARCHAN)

FROM NEWCASTLE TAXI RANK, TURN LEFT INTO TERMINUS STREET, TURN RIGHT AT VOORTREKKER STREET, TURN LEFT AT KIRKLAND STREET, ANI

ALTERNATIVE.

FROM NEWCASTLE TAXI RANK, TURN RIGHT AT TERMINUS STREET, TURN LEFT AT SUTHERLAND STREET, TURN LEFT AT HOSPITAL VIA PROVINCIAL HOSPITAL NEWCASTLE PRISON TURN RIGHT INTO ALLEN STREET, PROCEED TURN RIGHT INTOM1 LADYSMITH ROAD, TURN RIGHT TO INDIAN VILLAGE RETURN SAME ROUTE ACROSS N'1, LEFT INTO KILBARCHEN VILLAGE, TURN LEFT AT 4TH AVENUE RETURN SAME ROUTE TURN LEFT INTO INGAGANE ROAD, TURN LEFT TO KILBARCHEN GOLF CLUB RETURN SAME ROUTE TURN LEFT, AT BUTHELEZI STREET VIA OLD POWERSTATION. PROCEED STRAIGHT INTO INGAGANE TOWNSHIP TURN LEFT INTO INGAGANE CLUB INTO 3RD AVENUE AT INGAGANE TOWNSHIP OFFICE RETURN WITH SAME ROUTE TO MADADENI.

ALTERNATIVE

ROUTE FROM NEWCASTLE TAXI RANK PROCEED ACROSS TERMINUS STREET, TURN LEFT AT VOORTREKKER STREET, TURN RIGHT AT KIRKLAND STREET, PROCEED STRAIGHT TURN LEFT AT SUTHERLAND STREET VIA PICK N PAY SHOPPING CENTER VIA TECHNIKON SA. TURN LEFT AT HOSPITAL STREET PROCEED STRAIGHT TURN RIGHT ALLEN STREET VIA ARBOR PARK SUBURB, TURN LEFT ENTER N1TURN RIGHT INTO P483 ROAD TO MADADENI, OSIZWENI AND UTRECHT, TURN RIGHT KARBOCHEM VIA KARBOCHEM PROCEED STRAIGHT VIA ROY POINT CEMETERY, PROCEED STRAIGHT ENTER VEZIBUHLE SETTLEMENT (KNOWN AS EMPONGPONGWENI) RETURN WITH THE SAME ROUTE TO NEWCASTLE APPROVED TAXI RANK. ALTERNATIVE TO ROUTE11TURN RIGHT TO BALLANGEIGCH AND RETÚRN AND TURN LEFT TO VEZIBUHLE

2202BR2202BS00057622 - MADADENI TO OSIZWENI

FROM MADADENI TO OSIZWENI TOWNSHIP FROM MAGISTRATE OFFICE, MADADENI TOWNSHIP, TURN LEFT ENTER ROAD BETWEEN SECTION2 AND MUNICIPALITY OFFICES. TURN RIGHT AT BP GARAGE PROCEED STRAIGHT VIA IMBONGOLWENI CHURCH, VIA KHUZANI SHOPPING CENTRE VIA METHODIST CHURCH. SECTIONS 1 PROCEED STRAIGHT AT FOUR WAY STOP ON ROAD BETWEEN RIVERSIDE HOUSES AND SECTIONS TURN RIGHT AT KWAMABOYA. VIA EHASHINI STOP. VIA ST HOHN CHURCH, TURN RIGHT AT CHECKERS SHOPPING CENTER VIA CLINIC SECTIONS, TURN LEFT AT CLINIC, AND PROCEED VIA MADADENI LIBRARY, VIA BEER WHOLESALE DEPORT, VIA MAZIBUYE TESTING STATION. PROCEED STRAIGHT, AT ZENZELE SHOPPING CENTER, TURN RIGHT AND TURN LEFT VIA MADADENI HOSPITAL ROAD BETWEEN SECTIONS AND MADADENI HOSPITAL, TURN LEFT AT AMAZULU HIGH SCHOOL, TURN RIGHT AT ROAD INTERSECTION (ROAD BETWEEN SECTIONS AND MADADENI HOSPITAL, TURN LEFT AT TURN RIGHT AT MADADENI BREWERY VIA MOYOMUHLE TAXI RANK, TURN LEFT AT THE ROBOT ENTER ROAD TO OSIZWENI AND UTRECHT VIA NINE MILE STOP, VIA BLAAUBOSCH AREA, TURN RIGHT AT EMPANGENI, TURN LEFT ENTER OSIZWENI TOWNSHIP (SOUTH), PROCEED STRAIGHT VIA CHUBIMFUNDO S. P. SCHOOL AND VIA XOLANI HIGH SCHOOL. TURN RIGHT AT KWAMASHU STOP. TURN LEFT AT MPHAZIMA RESTAURANT AND HLANGANANI SHOPPING CENTRE, PROCEED STRAIGHT, TURN RIGHT AT KWAMASHU STOP. TURN LEFT AT MPHAZIMA RESTAURANT AND HLANGANANI SHOPPING CENTRE, PROCEED STRAIGHT, TURN RIGHT AT KWAMASHU STOP. TURN LEFT AT MPHAZIMA RESTAURANT AND HLANGANANI SHOPPING CENTRE, PROCEED STRAIGHT, TURN RIGHT AT KWAMASHU STOP. TURN LEFT AT MPHAZIMA RESTAURANT AND HLANGANANI SHOPPING CENTRE, PROCEED STRAIGHT, TURN RIGHT AT KWAMASHU STOP. TURN LEFT AT MPHAZIMA RESTAURANT AND HLANGANANI SHOPPING CENTRE, PROCEED STRAIGHT, TURN RIGHT AT MODAD INTERSECTION VIA OSIZWENI BUSINESS ARE, VIA POST OFFICE (OSIZWENI) AND S.A.P.S. STATION, TURN LEFT PROCEED STRAIGHT TO TOP TANK, TURN LEFT KWAMBHOKO (SAND SUPPLY DEPORT) VIA LONG HOMES HOUSSING, TURN RIGHT AT MATSHEKETSHENI SECTION, VIA KWA BOB SHOPPING CENTER. AND MASKOPHASINI, TURN LEFT AT DEPOT. ON THE THIRD ROAD FRO FROM MADADENI TO OSIZWENI TOWNSHIP FROM MAGISTRATE OFFICE. MADADENI TOWNSHIP, TURN LEFT ENTER ROAD BETWEEN SECTION2 AND THE THIRD ROAD FROM KHUZANI SHOPPING CENTRE, TURN RIGHT VIA KWAMAKHANYA SHOPPING CENTER, TURN RIGHT AT KWA VILAKAZI CORNER HOUSE, VIA 5 STAR CENTRE AND FIRE STATION OSIZWENI, AND TURN RIGHT AT T.V. LIQUOR STORE. PROCEED STRAIGHT VIA KAKALASPAN AREA (RURAL AREA) VIA MILLENNIUM CASH STORE. EMPOMPINI RETURN SAME ROUTE TO MADADENI TOWNSHIP.

2100F52202BQ00057623 - NEWCASTLE TO NEWCASTLE (IMPONDO/BAHLOKAZI)

FROM NEWCASTLE APPROVED TAXI RANK, TURN RIGHT AT TERMINUS STREET, TURN LEFT AT GURTHERLAND STREET, TURN RIGHT AT SCOTTS STREET, VIA PICK N PAY SHOPPING CENTRE, PROCEED STRAIGHT VIA CAPRICORNA HOTEL, ENTER BOUNDARY STREET AT LENOXTON TOWNSHIP, PROCEED VIA CALTEX GARAGE (PETROL), VIA RICHVIEW CIVIC HALL, VIA BABS SCRAP YARD, VIA NCANDU COMBINED SCHOOL, TURN LEFT AT CHEMSFORD ROAD, VIA FARMERS ASSOCIATION AUCTION SALE, TURN RIGHT TO ROAD 15/02 TO EKUSENI YOUTH DEVELOPMENT CENTRE, ENTER CHEMPSFORD ROAD, PROCEED STRAIGHT. AT CHEMPSFORD DAM, TURN RIGHT INTO ROAD 16/21 TO BAHLOKAZI HIGH SCHOOL. RETURN WITH THE SAME ROAD R6/21 FROM HAIGH SCHOOL VIA CHEMSFORD WATER WORKS, RETURN WITH THE SAME ROUTE FROM GIJIMA SCHOOL 16/21, TURN RIGHT AT CHELMSFORD DAM. RETURN WITH THE SAME ROUTE TO NEWCASTLE APPROVED TAXI RANK

2202BR2100F500057624 - MADADENI TO NEWCASTLE

FROM P1 SECTION 7(P) PROCEED STRAIGHT TO KWAMAKHULUKHULU SUPERMARKET, TURN LEFT AT THE CORNER PROCEED STRAIGHT, TURN RIGHT ENGULUBENI OR KUSAKUSA ENTER M-SECTION 7, VIA EYAKHO SHOPPING COMPLEX PROCEED STRAIGHT VIA EKHAMDUZE STORE, TURN LEFT AT LOKOTHWAYO BRICK & TILE SUPPLY, TURN RIGHT AT EKHAMDUZELIQUOR STORE ENTER L SECTION PROCEED, STRAIGHT TURN RIGHT, AT LEFT AT LOKOTHWAYO BRICK & TILE SUPPLY, TURN RIGHT AT EKHAMDUZELIQUOR STORE ENTER L SECTION PROCEED, STRAIGHT TURN RIGHT, AT INTERSECTION, ENTER ROAD BETWEEN SECTION 7 (LO AND SECTION 6, TURN LEFT PROCEED STRAIGHT, VIA AMAZULU HIGH SCHOOL, TURN LEFT AT EYETHU MOTORS SPARES, PROCEED STRAIGHT ON ROAD BETWEEN MADADENI HOSPITAL AND SECTIONS, TURN LEFT AT ZENZELE SHOPPING CENTRE ENTER ROAD BETWEEN SECTION 5 MADADENI HOSPITAL, PROCEED STRAIGHT TURN RIGHT ENTER ROAD SECTIONS AND OPEN VELD, VIA CRIPPLE CENTRE, VIA CIRCUIT OFFICE, VIA AMAJUBA TECHNOLOGY CENTRE PROCEED STRAIGHT TURN LEFT, VIA AMAJUBA COLLEGE, VIA MAGISTRATES OFFICE, VIA MADADENI POLICE STATION PROCEED STRAIGHT ACROSS ROBOT, TURN RIGHT ON PRIS ROAD, TO NEWCASTLE, VIA MATUKUSA NEW SETTLEMENT, TURN RIGHT KEYWAY ROBOT ENTER ASIPHEPHE ROAD PROCEED STRAIGHT ENTER ALBERT WESSELS DRIVE, VIA EMABHODINI PROCEED STRAIGHT VIA ENGINE GARAGE, PROCEED STRAIGHT ACROSS 4 WAY STOP TURN RIGHT AT ROBOT INTO FARADAY STREET, VIA KADBRO VEHICLE TESTING ENTER HARDWICK STREET, TURN OR PROCEED STRAIGHT, VIA VLAM CRESCENT TURN RIGHT AT HARDWICK STREET PROCEED STRAIGHT, TURN LEFT ALLEN STREET PROCEED STRAIGHT.

12.18 2202BR2100F500057611 - MADADENI TO NEWCASTLE

FROM KWAHOFINA ECANAN SECTION NEW SETTLEMENT HOUSING AND THE RIVERSIDE PROCEED STRAIGHT ON ROAD BETWEEN SECTION3 AND FROM KWAHOFINA ECANAN SECTION NEW SETTLEMENT HOUSING AND THE RIVERSIDE PROCEED STRAIGHT ON ROAD BETWEEN SECTION3 AND RIVERSIDE HOUSING AT FOUR WAY STOP PROCEED STRAIGHT VIA METHODIST CHURCH VIA SECTION CLINIC AND TAXI RANK, TURN RIGHT AT SECTION 1 RANK PROCEED STRAIGHT, TURN LEFT AT LUTHERAN CHURCH PROCEED STRAIGHT, TURN RIGHT EMBONGOLWENI CHURCH, VIA BP GARAGE, VIA AMAJUBA DISTRICT OFFICE IKHWEZI SECTION AND VIA SAPS STATION MADADENI AT ROBOT, TURN RIGHT TO INGAGANE INVERSION, TURN RIGHT AT THE ROBOT CROSSING INGAGANE RIVER VIA RAILWAY STATION MATUKUSA NEW TOWNSHIP AT KEYWAY MOTORS (MATUKUSA) ROBOT PROCEED STRAIGHT VIA RAILWAY STATION KARBOCHEM, TURN LEF ENTER ROAD N11 AND TURN RIGHT INTO ALLEN STREET TO NEWCASTLE, VIA ARBOR PARK TOWN HOUSES, PROCEED ON ALLEN STREET ENTER NEWCASTLE, TURN LEFT AT KIRKLAND STREET, TURN RIGHT AT VOORTREKKER STREET PROCEED STRAIGHT ACROSS TERMINUS STREET TAXI RANK. RETURN WITH THE SAME ROUTE TO MADADENI TOWNSHIP.

TURN RIGHT AT KEYWAY MOTORS ROBOT INTO ALBERT WESSELS ROAD VIA EMABHODINI NEWCASTLE TEXTILE INDUSTRIES AND HEAVY ENGINEERING INDUSTRY. PROCEED STRAIGHT VIA ENGINE GARAGE. VIA FOUR WAY STOP PROCEED STRAIGHT, TURN RIGHT AT ROBOT VIA KARDBRO TESTING STATION, TURN RIGHT ENTER HARDWICK STREET, TURN LEFT AT KINGS HOTEL INTO HARDING STREET PROCEED STRAIGHT, TURN RIGHT AT BP GARAGE AND BRAD LOWS FURNISHERS, INTO ALLEN STREET PROCEED STRAIGHT, TURN LEFT AT KIRKLAND STREET, TURN RIGHT INTO VOORTREKKER STREET PROCEED STRAIGHT ACROSS TERMINUS STREET ENTER NEWCASTLE APPROVED TAXI RANK. RETURN WITH SAME ROUTE TO MADADENI TOWNSHIP



LGKZNG09-2022-JUN REGION: ALL

12.19 K2NPR32000882OL98657 - MADADENI TO NEWCASTLE MALL.

FROM MADADENI TOWNSHIP IN SECTION 7 ALONG BHUNGANE ROAD PROCEED TO MBALENHLE TRADING STORE, AND RETURN ALONG BHUNGANE STREET, RIGHT TO MP1, PICK AND DROP, RIGHT TO MP1 STREET, PICK AND DROP, LEFT TO UNNAMED STREET, PICK UP PASSENGERS, RIGHT TO MM1 STREET, PICK UP PASSENGERS, RIGHT TO MAD9 (NKOSI MM) NGUBANE), PICK UP PASSENGERS, RIGHT TO UNNAMED STREET PICK UP PASSENGERS, RIGHT TO UNNAMED STREET, PICK UP PASSENGERS, RIGHT TO UNNAMED STREET, PICK UP PASSENGERS, RIGHT TO APARINCE MANGOSUTHU BUTHELEZI ROAD, LEFT TO PRINCE SHINGANGE ROAD, PICK UP PASSENGERS, RIGHT TO NKOSI BHAMBATHA ROAD, LEFT TO DR. F MDLALOSE STREET, LEFT TO AMAJUBA ROAD, PASS BP PETROL STATION, PASS AMAJUBA DISTRICT MUNICIPALITY OFFICES, RIGHT TO DR. MANDELA ROAD, RIGHT TO P483, PASS KWAMATHUKUZA, PICK AND DROP, LEFT TO N1, RIGHT TO ALLEN STREET, LEFT TO OAK STREET, LEFT TO NEWCASFLE MALL RAXI RANK AND RETURN ON THE SAME ROUTE TO MADADENI.

3)



GAZETTE

LGKZNG09-2022-JUN

REGION: ALL

Application Number: APP0140697

Applicant: M BUTHELEZI ID NO. 7405055786085

Association: ESIKHAWINI TAXI ASSOCIATION

Existing Licence Holder: MN DLAMINI 5)

ID NO. 8002200494084

Type of application: NORMAL TRANSFER

Vehicle Type: MINIBUS Region: KING CETSHWAYO 11)

Gazette Number: LGKZNG09-2022-JUN

Applicant Address: 4) **ESIKHAWINI**

Existing Licence Holder Address: 6) PO BOX 694

ESIKHAWINI 3887

8) Operating Licence Number: LGKZN0703001509

10) 1 X 15 (SEATED) + 0 (STANDING)

12.1 2207YW220B8L00179114 - ESIKHAWINI TO KWADLANGEZWA

> FROM ESIKHAWINI AND THEREAFTER TURNING INTO MTHOMBONI ROAD ACROSS THE ROBOTS AND CARRYING STRAIGHT DI567 AND STRAIGHT ACROSS P2 (NGOYE ROAD) AND STRAIGHT INTO D361 AND THERE AFTER TURNING RIGHT TO UNGOYE UNIVERSITY, KWADLANGEZWA TAXI RANK (POST OFFICE) PICKING UP PASSENGERS AT KWADLANGEZWA TAXI RANK AND RETURN ALONG THE SAME ROUTE IN RESPECT OF ETA AND THE ROUTE DEPARTING KWADLANGEZWA TAXI RANK TO POST OFFICE, MFUNDO STREET, PICK UP AND DROP OFF PASSENGERS, STRAIGHT TO CROSS ROAD R102 TO ESIKHAWINI TAXI RANK SITUATED AT MTHOMBENI ROAD DROP OFF AND PICK UP, PASSENGERS AT ESIKHAWINI TAXI RANK AND RETURN ALONG THE SAME ROUTE IN RESPECT OF KTA, THE RETURN ROUTE FOR KTA SHALL EXACTLY BE SIMILAR AS THAT OF ETA BY DEFINITION.

2)

2207YW2207W300050655 - ESIKHAWINI (MPEMBENI) TO RICHARDS BAY 12.2

DEPART ESIKHAWINI TAXI RANK, TURN RIGHT INTO MTHOMBONI ROAD, CARRY STRAIGHT ACROSS MDLEBE MPUMA ROBOTS ALONG **18**87 TO MPEMBENI (LEXON TEA ROOM), TURN BACK ALONG 1887, STRAIGHT DOWN THE B10 (P106), PAST MADLANKALA, TURN RIGHT INTO R34 (JOHN ROSS PARKWAY), TURN LEFT INTO WEST CENTRAL ARTERIAL, CARRY STRAIGHT TO BULLION BOULEVARD, THEN LEFT INTO TAXI CITY RANK RICHARDSBAY ALONG THE SAME ROUTE.

12.3 2207YW2207W300050647 - ESIKHAWINI TO RICHARDSBAY

> DEPART ESIKHAWINI TAXI RANK, TURN LEFT INTO MTHOMBONI ROAD, RIGHT INTO MDLEBE MPUMA (EAST), INTO MELONI (#106). CARRY STRAIGHT DOWN THE B10 (P106), PAST MADLANKALA, TURN RIGHT INTO R34 (JOHN ROSS PARKWAY), TURN LEFT WEST CENTRAL ARTERIAL CARRY STRAIGHT INTO BULLION BOULEVARD, THEN TURN LEFT INTO TAXI CITY RANK RICHARDSBAY, RETURN ALONG THE SAME ROUTE.

12.4 2207YW2207X,100050654 - ESIKHAWINI TO EMPANGENI I OT63

DEPART ESIKHAWINI RANK, TURN LEFT INTO MTHOMBONI ROAD, STRAIGHT INTO D1567, TURN RIGHT INTO N2, LEFT INTO R34 (JOHN ROSS PARKWAY), STRAIGHT INTO MAIN ROAD, OFF LOADING AT SPEEDY, TURN LEFT INTO PRESIDENT SWART AVENUE, OFF LOADING AT CENTRAL PARK, TOTAL GARAGE, TURN RIGHT INTO MAXWELL STREET, THEN LEFT INTO LOT63 TAXI RANK EMPANGENI AND RETURN ALONG THE SAME ROUTE.

12.5 2207YW2207W300050648 - ESIKHAWINI TO RICHARDS BAY VIA ALTON

2. DEPART ESIKHAWINI RANK, LEFT INTO MTHOMBONI ROAD, RIGHT INTO MDLEBE MPUMA (EAST), INTO MELONI (P106), CARRY ON STRAIGHT DOWN THE B10 (P106), PAST MADLANKALA, TURN RIGHT INTO R34 (JOHN ROSS PARKWAY), TURN RIGHT INTO ALUMINA ALLEE,100 METRES AWAY FROM THE ROAD, OFF LOADING AT BUS STOP (MARINGINI), RETURN. STRAIGHT ACROSS ALUMINA ALLEE, OFF LOADING AT AMALGAMATED, ENGINE GARAGE, IKHWEZI DEPORT BELL, SHELL GARAGE, ZOBF, DOLLAR DRIVE, TURN RIGHT AND LEFT INTO BULLION BOULEVARD AND TURN LEFT INTO TAXI RANK RICHARDSBAY, AND RETURN ALONG THE SAME

ROUTE

2207YW2207XJ00050650 - ESIKHAWINI TO EMPANGENI RAIL

DEPART ESIKHAWINI RANK, TURN LEFT INTO MTHOMBONI ROAD, CARRY STRAIGHT INTO D1567, TURN RIGHT INTO N2 (FREEWAY), TURN LEFT INTO R34 (JOHN ROSS PARKWAY), STRAIGHT INTO TANNER ROAD, OFF LOADING AT KENTUCKY, POST OFFICE, EMRICMOTORS AND TURN LEFT INTO B RANK, OFF LOADING THEN TURN INTO MAIN ROAD, TURN LEFT AND RIGHT GRANTHAM HIGHWAY, BACK INTO 834, TURN RIGHT INTO MAXWELL STREET, THEN LEFT INTO LOT63 TAXI RANK, TURN RIGHT INTO N2 (NGOYA X ROADS) STRAIGHT

TO EMPANGNI CIRCLE, LEFT INTO TANNER ROAD, THEN RIGHT INTO B-RANK, TURN RIGHT INTO TANNER ROAD, TURN LEFT INTO 834, RIGHT INTO MAXWELL STREET, LEFT INTO LOT63, TAXI RANK EMPANGENI AND RETURN ALONG THE SAME ROUTE.

2207YW2207XJ00050657 - ESIKHAWINI (PORT DUNFORD) TO EMPANGENI

DEPART ESIKHAWINI RANK TO PORT DUNFORD, ALONG 1537 TO KWAMOLI TEA ROOM AND TURN BACK ALONG 1537, TURN LEFT INTO D1597, STRAIGHT TO MASONGO X ROADS, TURN LEFT INTO MDLEBE MPUMA, RIGHT INTO MELONI (P106), CARRY STRAIGHT DOWNTHE B10 (P106), PAST MADLANKAL, TURN LEFT INTO R34 (JOHN ROSS PARKWAY), TURN LEFT INTO TANNER ROAD, OFFLOADING AT KENTUCKY, POST OFFICE, EMRIC MOTORS, LEFT INTO BANK BACK INTO MAIN ROAD, LEFT AND RIGHT INTO GRANTAM HIGHWAY, TURN RIGHT INTO MAXWELL STREET, THEN LEFT INTO LOCAL TAXY BANK EMPANCENT AND POLITICAL OF TAXY BANK EMPANCENT AND POLITI INTO LOT 63 TAXI RANK EMPANGNI, AND RETURN ALONG THE SAME ROUTE.



LGKZNG09-2022-JUN

REGION: ALL

12.8

2207YW2207YW00050661 - 1.PASSENGERS MAY BE PICKED UP AND/OR SET DOWN ONLY AT DESIGNATED TAXI RANK OR TAXI STOP, WHICH SHALL EXCLUDE BUS STOPS.

2.ENTRY OR RANKING ON PRIVATE PROPERTY IS NOT PERMITTED WITHOUT WRITTEN PERMISSION OF THE LANDLORD, A COPY OF WHICH MUST BE SUPPLIED TO THE BOARD.

3.WITHOUT HAVING ENTERED INTO AN AGREEMENT WITH OTHER OPERATORS

3.WITHOUT HAVING ENTERED INTO AN AGREEMENT WITH OTHER OPERATORS ON A COMMON ROUTE, AS CONTEMPLATED BY SECTION88(2)(B) OF ACT 22 OF 2000, THE PICKING UP OR SETTING DOWN OF PASSENGERS ON SUCH ROUTE IS NOT PERMITTED. A COPY OF SUCH AGREEMENT MUST BE SUPPLIED TO THE BOARD.

4.AT RANKS, WHETHER ON – STREET OR OFF – STREET, ONLY THE TAXIS THAT CAN BE ACCOMODATED IN THE DEMARCATED AREA MAY OCCUPY THE RANK, EXCESS VEHICLES MUST HOLD ELSEWHERE AT DESIGNATED HOLDING AREAS.

5.RANK PERMITS OR LETTERS OF AUTHORITY MUST BE PRODUCED IN RESPECT OF ALL RANKS IN MUNICIPAL AREAS. IN PARTICUL AR MAJOR

RESPECT OF ALL RANKS IN MUNICIPAL AREAS, IN PARTICULAR MAJOR TOWNS AND CITIES AND IN PARTICULAR INTER-PROVINCIAL DESTINATIONS.

DESTINATIONS.

6. THE ALLOCATION OF ANY ROUTE OR PORTION OF A ROUTE IS SUBJECT TO THE CONDITION THAT IT HAS BEEN APPROVED AND ALLOCATED IN GOOD FAITH AND THAT SUCH ROUTE WILL BE INVALID SHOULD IT TRANSPIRE THAT THE ROUTE OR PORTION THEREOF WILL, OR HAS CAUSED CONFLICT DUE TO IT HAVING BEEN APPROVED BASED ON INCORRECT OR FALSE INFORMATION SUPPLIED TO THE BOARD OR AS A RESULT OF AN ERROR. IN SUCH INSTANCE THE OPERATING LICENCE MUST BE RETURNED TO THE BOARD FOR CORRECTION.

7.THE VEHICLE MUST BE COVERED BY MOTOR VEHICLE INSURANCE AS WELL AS PERSONAL LIABILITY INSURANCE

AS PERSONAL LIABILITY INSURANCE



LGKZNG09-2022-JUN

REGION: ALL

Application Number: APP0140707

Applicant: KJ NZAMA 3)

ID NO. 6212315487087 Association: ZAMOKUHLE TAXI ASSSOCIATION (PORT SHEPS)

Existing Licence Holder: NOT APPLICABLE **ID NO.** NOT APPLICABLE 5)

Type of application: NEW OPERATING LICENCE

Vehicle Type: MINIBUS

Region: UGU-OGWINI 11)

2) Gazette Number: LGKZNG09-2022-JUN

Applicant Address: 4) P.O BOX 2502 PORT SHEPSTONE

Existing Licence Holder Address: NOT APPLICABLE 6)

Operating Licence Number: LGKZN1003000382 8)

1 X 15 (SEATED) + 0 (STANDING) 10)

2100HE21004R10054976 - PORT SHEPSTONE TO DURBAN 12.1

PORT SHEPSTONE ALONG RYDER STREET JOINING R102 TO HIBBERDENE LOAD HIBBERDENE, FAFA, UMKOMAAS, AMANZIMTOTI JOINING JOURNEY ROAD TO OFF LOAD ISIPHINGO, REUNION, WEMA TO BROOK STREET 61, AND RETURN TO PORT SHEPSTONE OFFLOAD, UMTHWALUME, HIBBERDENE TO PORT SHEPSTONE TAXI RANK RYDER STREET.

12.2 22067A22066O10054977 - 2. PORT SHEPSTONE TO UMZINTO

PORT SHEPSTONE TAXI RANK ALONG RYDER STREET JOINING R102 TO HIBBERDEN JOINING SEZELA ROAD TO UMZINTO TAXI RANK RETURN TO PORT SHEPSTONE TAXI RANK OFF LOAD FAFA, HIBBERDENE DIRECT TO PORT SHEPSTONE TAXI RANK.



LGKZNG09-2022-JUN

REGION: ALL

Application Number: APP0140711

3) Applicant: TA BLOSE

ID NO. 6912235601085

Association: THUTHUKANI TAXI ASSOCIATION (HARDING)

Existing Licence Holder: NR NDADANE 5)

ID NO. 7208060385087

- Type of application: NORMAL TRANSFER 7)
- Region: UGU-OGWINI 11)

12.1

Vehicle Type: MINIBUS 91

- Gazette Number: LGKZNG09-2022-JUN 2)
- **Applicant Address:** 4) WARD 06 ENYANISWENI, KWAMACHI PORTSHEPSTONE 4650

4680

- **Existing Licence Holder Address:** 6) P.O BOX 4682 HARDING
- Operating Licence Number: LGKZN1003000507 8)
- 1 X 15 (SEATED) + 0 (STANDING) 10)
- 22026D22026D00052013 HARDING TAXI RANK TO WEZA SAWMILL

FROM APPROVED TAXI RANK IN HARDING TURN LEFT TO FIELD STREET UPON REACHING THE INTERSECTION, TURN LEFT INTO LIVINGSTONE STREET UNTIL YOU APPROACH THE LIVINGSTONE / HAWKINS STREET INTERSECTION; TURN RIGHT INTO HAWKINS STREET LEADING TO №. PROCEED ALONG N2 AND TURN LEFT (WEZA ROAD) INTO APPROVED TAXI RANK IN SAWMILL. OFFLOAD, LOAD AND RETURN ALONG THE FORWARD

12.2 22026D21004R10052004 - HARDING TAXI RANK TO DURBAN.

> APPROVED TAXI RANK IN HARDING , TURN LEFT TO FIELD STREET UPON REACHING THE INTERSECTION, TURN LEFT INTO LIVINGSTONE STREET UNTIL APPROACHING LIVINGSTONE / HAWKINS STREET INTERSECTION, TURN RIGHT INTO HAWKINS STREET LEADING TO N. PROCEED ALONG N.2 AND TURN TO THE RIGHT (EAST) PROCEED AND TURN LEFT INTO JOYNER ROAD, TURN LEFT INTO PROSPECTON ROAD, TURN RIGHT TO WILCOX ROAD, TURN RIGHT TO HILD WILCOX ROAD, TURN RIGHT TO HILD WILCOX ROAD, TURN RIGHT TO MOBENI ROAD JOIN HIMALAYAS ROAD (PENDLEBURY ROAD), TO RANK59A (OFFLOAD & LOAD), (SWINTON ROAD), PROCEED TO N2 UNTIL YOU JOIN SMITH STREET, WARWICK AVENUE, OLD DUTCH ROAD, CENTENARY UNTIL YOU JOIN SMITH STREET, WARWICK AVENUE, OLD DUTCH ROAD, CENTENARY UNTIL YOU REACH RANK B. OFFLOAD, LOAD AND RETURN ALONG THE FORWARD ROUTE IN REVERSE.

12.3 22026D22026D00052007 - HARDING TAXI RANK TO IZINGOLWENI.

FROM APPROVED TAXI RANK IN HARDING, TURN LEFT INTO FIELD STREET UPON REACHING THE INTERSECTION YOU TURN LEFT INTO LIVINGSTONE STREET UNTIL YOU APPROACH THE LIVINGSTONE / HAWKINS STREET INTERSECTION; TURN RIGHT INTO HAWKINS STREET LEADING TO 12. PROCEED ALONG N2AND TURN TO THE RIGHT (EAST) PROCEED UNTIL YOU TURN TO THE RIGHT INTO APPROVED TAXI RANK IN IZINGOLWENI. OFFLOAD, LOAD AND RETURN ALONG THE FORWARD ROUTE IN REVERSE.

12.4 22026D22068T10052008 - HARDING TAXI RANK TO PIETERMARITZBURG.

> FROM HARDING TAXI RANK, TURN LEFT TO FIELD STREET, UPON REACHING THE INTERSECTION, TURN LEFT INTO LIVINGSTONE STREET UNTIL APPROACHING THE LIVINGSTONE / HAWKINS STREET INTERSECTION AND TURN RIGHT INTO HAWKINS STREET LEADING TO NZ. AT NZ, TURN TO THE LEFT (WEST) PROCEED UNTIL TURNING RIGHT TO R56. PROCEED ALONG R56 AND PASS UMZIMKULU, IXOPO, RICHMOND, AND AT PIETERMARITZBURG EITHER TURN LEFT INTO COLLEGE ROAD OR TURN LEFT INTO COMMERCIAL ROAD UNTIL JOINING LONGMARKET STREET INTO APPROVED TAXI RANK IN PIETERMARITZBURG. OFFLOAD, LOAD AND RETURN ALONG THE FORWARD ROUTE IN REVERSE.

ONLY DROP OFF AT MZIMKHULU, IXOPO AND RICHMOND.

12.5 22026D22024E10052009 - HARDING TAXI RANK TO KOKSTAD.

> FROM APPROVED TAXI RANK IN HARDING TURN LEFT INTO FIELD STREET UPON REACHING THE INTERSECTION, TURN LEFT INTO LIVINGSTONE STREET UNTIL YOU APPROACH THE LIVINGSTONE / HAWKINS STREET INTERSECTION TURN RIGHT INTO HAWKINS STREET LEADING TO 1/2. PROCEED ALONG N2 AND TURN LEFT (WEST) JOIN R56 AND PROCEED INTO APPROVED TAXI RANK IN KOKSTAD TAXI RANK OFFLOAD, LOAD AND RETURN ALONG THE FORWARD ROUTE IN REVERSE

22026D22026D00052010 - HARDING TAXI RANK TO EGUGWINI

FROM APPROVED TAXI RANK IN HARDING TURN LEFT TO FIELD STREET UPON REACHING THE INTERSECTION, TURN LEFT INTO LIVINGSTONE STREET UNTIL APPROACHING THE LIVINGSTONE / HAWKINS STREET INTERSECTION; TURN RIGHT INTO HAWKINS STREET LEADING TO N2. PROCEED ALONG N2 AND TURN TO THE RIGHT, PROCEED UNTIL YOU TURN TO THE LEFT TO UMZIMKULU ROAD AND PROCEED INTO APPROVED TAXI RANK IN GUGWINI. OFFLOAD, LOAD AND RETURN ALONG THE FORWARD ROUTE IN REVERSE.

22026D22026D00052014 - HARDING TAXI RANK TO KWA MBOTHO. 12.7

FROM APPROVED TAXI RANK IN HARDING TURN LEFT TO FIELD STREET UPON REACHING THE INTERSECTION TURN LEFT INTO LIVINGSTONE STREET UNTIL APPROACHING THE LIVINGSTONE / HAWKINS STREET INTERSECTION, TURN RIGHT INTO HAWKINS STREET LEADING TO M2. PROCEED ALONG N2 AND TURN RIGHT (EAST), PROCEED INTO APPROVED TAXI RANK IN KWAMBOTHO. OFFLOAD, LOAD AND RETURN ALONG THE FORWARD ROUTE IN

12.8 22026D22026D00052016 - HARDING TAXI RANK TO NYUSWA.

> FROM APPROVED TAXI RANK IN HARDING TURN LEFT TO FIELD STREET UPON REACHING THE INTERSECTION, YOU TURN LEFT INTO LIVINGSTONE STREET UNTIL YOU APPROACH THE LIVINGSTONE / HAWKINS STREET INTERSECTION; TURN RIGHT INTO HAWKINS STREET LEADING TO №. PROCEED ALONG N2 AND TURN RIGHT (EAST), PROCEED INTO APPROVED TAXI RANK IN NYUSWA. OFFLOAD, LOAD AND RETURN ALONG THE

129 22026D22067A10052006 - HARDING TO PORT SHEPSTONE

> UPON LEAVING HARDING TAXI RANK, TURN LEFT TO FIELD STREET UPON REACHING THE INTERSECTION, TURN LEFT INTO LIVINGSTONE STREET UNTIL APPROACHING THE LIVINGSTONE / HAWKINS STREET INTERSECTION, AND TURN RIGHT INTO HAWKINS STREET LEADING TO NOT PROCEED ALONG NOT THE RIGHT (EAST) AND PROCEED TO APPROVED TAXI RANK IN PORT SHEPSTONE. OFFLOAD, LOAD AND RETURN ALONG THE FORWARD ROUTE IN REVERSE

12.10 22026D22026D00052012 - HARDING TO EKHWEZI

2202002202000002012 - IRANDING 10 ERRIVEZ:
FROM APPROVED TAXI RANK IN HARDING TURN LEFT TO FIELD STREET UPON REACHING THE INTERSECTION, YOU TURN LEFT INTO LIVINGSTONE
STREET UNTIL APPROACHING THE LIVINGSTONE / HAWKINS STREET INTERSECTION; TURN RIGHT INTO HAWKINS STREET LEADING TO No. PROCEED
ALONG N2 AND TURN LEFT (WEST) PROCEEDS INTO APPROVED TAXI RANK IN IKHWEZI (WEZA ROAD). OFFLOAD, LOAD AND RETURN ALONG THE FORWARD ROUTE IN REVERSE.



LGKZNG09-2022-JUN

REGION: ALL

| 12.11 | 22026D22026D00052015 - HARDING TO SANTOMBE

FROM APPROVED TAXI RANK IN HARDING TURN LEFT TO FIELD STREET UPON REACHING THE INTERSECTION, TURN LEFT INTO LIVINGSTONE STREET UNTIL APPROACHING LIVINGSTONE / HAWKINS STREET INTERSECTION, TURN RIGHT INTO HAWKINS STREET LEADING TO 1/2. PROCEED ALONG N2 AND TURN RIGHT (EAST), PROCEED INTO APPROVED TAXI RANK IN SANTOMBE. OFFLOAD, LOAD AND RETURN ALONG THE FORWARD ROUTE IN REVERSE.

12.12 22026D22026D00052017 - HARDING TO RIETVLEI

FROM APPROVED TAXI RANK IN HARDING TURN LEFT TO FIELD STREET UPON REACHING THE INTERSECTION, TURN LEFT INTO LIVINGSTONE STREET UNTIL APPROACHING THE LIVINGSTONE/HAWKINS STREET INTERSECTION; TURN RIGHT INTO HAWKINS STREET LEADING TO 12. PROCEED ALONG N2 AND TURN LEFT (WEZA) PROCEED UNTIL YOU JOIN 766 (MANUBER) AND TURN RIGHT AND PROCEED INTO APPROVED TAXI RANK IN RIETVLEI. OFFLOAD, LOAD AND RETURN ALONG THE FORWARD ROUTE IN REVERSE.

12.13 22026D22026D00052018 - HARDING TO NGUNJINI

FROM APPROVED TAXI RANK IN HARDING TURN LEFT TO FIELD STREET UPON REACHING THE INTERSECTION, YOU TURN LEFT INTO LIVINGSTONE STREET UNTIL YOU APPROACH THE LIVINGSTONE / HAWKINS STREET INTERSECTION; TURN RIGHT INTO HAWKINS STREET LEADING TO NOT PROCEED ALONG NOT AND TURN LEFT AND PROCEED UNTIL YOU TURN TO THE RIGHT AT SINGISI ROAD AND PROCEED INTO APPROVED TAXI RANK IN NGUNGINI. OFFLOAD, LOAD AND RETURN ALONG THE FORWARD ROUTE IN REVERSE.

12.14 22026D22026D00052019 - HARDING TO KWA-GQIGQA

FROM APPROVED TAXI RANK IN HARDING TURN LEFT TO FIELD STREET UPON REACHING THE INTERSECTION, LEFT INTO LIVINGSTONE STREET UNTIL APPROACHING THE LIVINGSTONE / HAWKINS STREET INTERSECTION, TURN RIGHT INTO HAWKINS STREET LEADING TO NO. AT HAWKINS STREET TURN LEFT AND PROCEED ALONG BIZANA ROAD UNTIL YOU TURN TO THE LEFT TO KWA-GQIGQA ROAD 1827 AND PROCEED INTO APPROVED TAXI RANK. OFFLOAD, LOAD AND RETURN ALONG THE FORWARD ROUTE IN REVERSE.

12.15 22026D22026D00052011 - HARDING TO KWA-JALI

FROM APPROVED TAXI RANK IN HARDING TURN LEFT TO FIELD STREET UPON REACHING THE INTERSECTION, TURN LEFT INTO LIVINGSTONE STREET UNTIL APPROACHING THE LIVINGSTONE I HAWKINS STREET INTERSECTION; AND TURN RIGHT INTO HAWKINS STREET LEADING TO NO. PROCEED A ALONG NO. AND TURN LEFT (WEST), PROCEED UNTIL TURNING TO THE LEFT (WEZA ROAD), PROCEED AGAIN INTO APPROVED TAXI RANK IN KWA-JALI (D862). OFFLOAD, LOAD AND RETURN ALONG THE FORWARD ROUTE IN REVERSE.

2)



Application Number: APP0140714

GAZETTE

LGKZNG09-2022-JUN

REGION: ALL

Gazette Number: LGKZNG09-2022-JUN

1 '		,	
3)	Applicant: N MTHEMBU ID NO. 9905190860081 Association: NGWELEZANE TAXI ASSOCIATION	4)	Applicant Address: P O BOX 78372 EMPANGENI 3880
5)	Existing Licence Holder: HR MTHEMBU ID NO. 6102205507088	6)	Existing Licence Holder Address: PO BOX 78372 EMPANGENI
			3880
7)	Type of application: DECEASED TRANSFER	8)	Operating Licence Number: LGKZN0703000272
9)	Vehicle Type: MINIBUS	10)	1 X 15 (SEATED) + 0 (STANDING)
11)	Region: KING CETSHWAYO		
12.1	2207XF2207W300052136 - NGWELEZANE TO RICHARDSBAY FROM NGWELEZANE INTO NGWELEZANE ROAD LEFT INTO TANNER AND RI GELEIRGANG AND TURN INTO ALLUMINA ALLE TO CHACKLINE TURN RIGHT OR RIGHT INTO CBD AND RETURN PROCEED TO JOHN ROSS HIGHWAY BY ALKAN STRAND (BEACHES) AND RETURN.	INTO GU	JIDEN GRACHT TURN LEFT INTO BULLION BOULAVARD TURN LEFT
12.2	2207XF2207XJ00181460 - NGWELEZANE TO EMPANGENI AND EMPANGENI R	AIL.	
	FROM APPROVED TAXI RANK IN NGWELEZANE BY NGWELEZANE ROAD PIC VILLAGE PICK AND DROP LEFT INTO INQE AVENUE PICK AND DROP LEFT IN		

AND DROP TURN RIGHT INTO R34 ESHOWE ROAD TURN LEFT INTO MAXWELL STREET DROP OFF TURN RIGHT INTO R34 ESHOWE ROAD TURN LEFT INTO WEIGHTMAN AVENUE PICK AND DROP TURN LEFT INTO APOLO AVE PICK AND DROP TO PRESIDENT SWART AND RETURN.

12.3 2207XF2207XJ00181463 - ALTERNATIVE.

FROM NGWELEZANE ROAD LEFT INTO INKANYAMBA DRIVE PICK AND DROP LEFT INTO INQE AVENUE AT UMHLATHUZE VILLAGE PICK AND DROP TURN RIGHT INTO INKANYAMBA DRIVE PICK AND DRIVE TURN LEFT INTO NGWELEZANE ROAD PICK AND DROP TURN LEFT INTO TANNER ROAD TURN RIGHT INTO APPROVED TAXI RANK AND RETURN.

12.4 2207XF2207XJ00181464 - NGWELEZANE TO EMPANGENI AND EMPANGENI RAIL ALTERNATIVE

FROM NGWELEZANE ROAD TURN LEFT INTO DUNNFORD ROAD PICK AND DROP TURN LEFT INTO PRESIDENT SWART PICK UP AND DROP TURN RIGHT INTO WEIGHTMAN AVENUE TURN RIGHT INTO OXLAND STRAIGHT TO MAXWELL STREET PICK AND DROP TURN LEFT INTO LOT63 DROP OFF AND RETURN.

12.5 2207XF2207XJ00181465 - NGWELEZANE TO EMPANGENI AND EMPANGENI RAIL AL TERNATIVE

FROM DUNNFORD ROAD TURN RIGHT INTO PRESIDENT SWART PICK AND DROP TURN LEFT INTO PAUL AVENUE PICK AND DROP TURN LEFT INTO HOSPITAL ROAD PICK AND DROP TURN LEFT INTO UNION STREET PICK AND DROP TURN RIGHT INTO COMMERCIAL ROAD PICK AND DROP TURN LEFT INTO MAXWELL STREET TURN RIGHT INTO LOT63 DROP OFF AND RETURN.

12.6 2207XF220BBU00181466 - NGWELEZANE TO ISIGISI.

FROM APPROVED TAXI RANK IN NGWELEZANE LEFT INTO EMANGWENI HIGHWAY TURN LEFT MAKHOSONKE ROAD PICK AND DROP TURN RIGHT INKANYEZI ROAD PICK AND DROP TURN LEFT INTO MADLEBE ROAD PICK AND DROP TO ISIGISI AND RETURN.

12.7 2207XF2207XJ00052134 - NGWELEZANE TO EMPANGENI AND EMPANGENI RAIL
FROM NGWELEZANE INTO NGWELEZANE TO EMPANGENI AND EMPANGENI RAIL
FROM NGWELEZANE INTO NGWELEZANE ROAD TURN LEFT INTO TANNER ROAD AND TURN RIGHT INTO RANK B AND RETURN OR PROCEED TO
TANNER ROAD AND TURN RIGHT THEN TURN LEFT INTO MAIN ROAD(ESHOWE ROAD) AND LEFT INTO FRANK BULL AND RIGHT INTO OLD MAIN ROAD,
TURN RIGHT OXLAND ROAD TO MAXWELL ROAD AND TURN LEFT INTO LOT63 OR PROCEED TO COMMERCIAL ROAD AND TURN RIGHT THEN LEFT
INTO UNION STREET TO NPA (WAR MEMORIAL HOSPITAL) AND LEFT INTO UKHULA STREET TURN RIGHT INTO BIYELA STREET AND LEFT INTO
MAXWELL STREET AND TURN LEFT INTO SMITH STREET AND RIGHT TO COMMERCIAL ROAD OR TURN LEFT FROM NGWELEZANE INTO WESTERN
BYPASS MR 166 (MELMOTH ROAD) AND PROCEED TO UKHULA STREET OR TURN RIGHT INTO BIYEN (ESHOWE ROAD), AND TURN LEFT INTO
MAXWELL STREET AND RETURN OR FROM NGWELEZANE ROAD TURN LEFT INTO DUNFORD ROAD AND TURN LEFT INTO GEMIN ROAD RAND LEFT INTO
SIGMA CRESCENT PROCEED TO GEMIN ROAD TURN LEFT TO DUNFORD ROAD AND TURN LEFT INTO PRESIDENT SWART AND LEFT INTO MAIN ROAD
OR TURN LEFT INTO PRESIDENT SWART TURN RIGHT INTO DUNN ROAD AND LEFT OF FRANK BULL.

12.8 2207XF2207XJ00052135 - NGWELEZANE TO KWADLANGWEZWA FROM NGWELEZANE INTO NGWELEZANE ROAD TURN RIGHT INTO (OLD N3) R102 TURN RIGHT INTO UNIVERSITY PARK AND RETURN.



LGKZNG09-2022-JUN

REGION: ALL

1)	Application Number: APP0140715	2)	Gazette Number: LGKZNG09-2022-JUN
3)	Applicant: N MTHEMBU ID NO. 9905190860081 Association: NGWELEZANE TAXI ASSOCIATION	4)	Applicant Address: P O BOX 78372 EMPANGENI 3880
5)	Existing Licence Holder: HR MTHEMBU ID NO. 6102205507088	6)	Existing Licence Holder Address: PO BOX 78372 EMPANGENI
	Town of any North and DECEACED TRANSFER		3880
7)	Type of application: DECEASED TRANSFER	8)	Operating Licence Number: LGKZN0703001169
9) 11)	Vehicle Type: MINIBUS Region: KING CETSHWAYO	10)	1 X 14 (SEATED) + 0 (STANDING)
12.1	2207XF2207W300052136 - NGWELEZANE TO RICHARDSBAY FROM NGWELEZANE INTO NGWELEZANE ROAD LEFT INTO TANNER AND I GELEIRCANG AND TURN INTO ALLUMINA ALLE TO CHACKLINE TURN RIGHOR RIGHT INTO CBD AND RETURN PROCEED TO JOHN ROSS HIGHWAY B'ALKAN STRAND (BEACHES) AND RETURN.	IT INTO G	JIDEN GRACHT TURN LEFT INTO BULLION BOULAVARD TURN LEFT
12.2	2207XF2207XE00057777 - NGWELEZANE TO NDABAYAKHE FROM NGWELEZANE INTO NGWELEZANE ROAD TURN RIGHT INTO (OLD N NGWELEZANE HOSPITAL.	2) R102 TI	JRN RIGHT INTO D1557 AND RETURN OR PROCEED TO
12.3	2207XF2207XF00057778 - NGWELEZANE TO NQUTSHINI FROM NGWELEZANE INTO NGWELEZANE INTO THANDUYISE DRIVE OR MANGOSUTHU HIGHWAY TURN LEFT INTO DI557 AND RETURN (IF MANGOSUTHU HIGHWAY TURN RIGHT).		
12.4	2207XF2207UI00057779 - NGWELEZANE TO MATSHANA FROM NGWELEZANE INTO AMANGWE HIGHWAY PROCEED TO D880 AND F	RETURN O	R TURN LEFT INTO MADLEBE ROAD AND RETURN.
12.5	2207XF2207XJ00181460 - NGWELEZANE TO EMPANGENI AND EMPANGENI	RAIL.	
	FROM APPROVED TAXI RANK IN NGWELEZANE BY NGWELEZANE ROAD P VILLAGE PICK AND DROP LEFT INTO INQE AVENUE PICK AND DROP LEFT AND DROP TURN RIGHT INTO R34 ESHOWE ROAD TURN LEFT INTO MAXW INTO WEIGHTMAN AVENUE PICK AND DROP TURN LEFT INTO APOLO AVE	INTO INKA ELL STRE	NYAMBA DRIVE TURN RIGHT INTO MR66 WESTERN BYPASS PICK ET DROP OFF TURN RIGHT INTO R34 ESHOWE ROAD TURN LEFT
12.6	2207XF2207XJ00181463 - ALTERNATIVE.		
	FROM NGWELEZANE ROAD LEFT INTO INKANYAMBA DRIVE PICK AND DR TURN RIGHT INTO INKANYAMBA DRIVE PICK AND DRIVE TURN LEFT INTO RIGHT INTO APPROVED TAXI RANK AND RETURN.		
12.7	2207XF2207XJ00181464 - NGWELEZANE TO EMPANGENI AND EMPANGENI ALTERNATIVE	RAIL	
	FROM NGWELEZANE ROAD TURN LEFT INTO DUNNFORD ROAD PICK AND INTO WEIGHTMAN AVENUE TURN RIGHT INTO OXLAND STRAIGHT TO MAX RETURN.		
12.8	2207XF2207XJ00181465 - NGWELEZANE TO EMPANGENI AND EMPANGENI ALTERNATIVE.	RAIL	
	FROM DUNNFORD ROAD TURN RIGHT INTO PRESIDENT SWART PICK AND HOSPITAL ROAD PICK AND DROP TURN LEFT INTO UNION STREET PICK A INTO MAXWELL STREET TURN RIGHT INTO LOT63 DROP OFF AND RETUR	ND DROP	
12.9	2207XF220BBU00181466 - NGWELEZANE TO ISIGISI.		
	FROM APPROVED TAXI RANK IN NGWELEZANE LEFT INTO EMANGWENI HI INKANYEZI ROAD PICK AND DROP TURN LEFT INTO MADLEBE ROAD PICK	GHWAY T AND DRO	URN LEFT MAKHOSONKE ROAD PICK AND DROP TURN RIGHT P TO ISIGISI AND RETURN.
12.10	2207XF2207XJ00052134 - NGWELEZANE TO EMPANGENI AND EMPANGENI FROM NGWELEZANE INTO NGWELEZANE ROAD TURN LEFT INTO TANNER TANNER ROAD AND TURN RIGHT THEN TURN LEFT INTO MAIN ROAD(ESH TURN RIGHT OXLAND ROAD TO MAXWELL ROAD AND TURN LEFT INTO LO INTO UNION STREET TO NPA (WAR MEMORIAL HOSPITAL) AND LEFT INTO MAXWELL STREET AND TURN LEFT INTO SMITH STREET AND RIGHT TO C BYPASS MR 166 (MELMOTH ROAD) AND PROCEED TO UKHULA STREET OF MAXWELL STREET AND RETURN OR FROM NGWELEZANE ROAD TURN LE SIGMA CRESCENT PROCEED TO GEMIN ROAD TURN LEFT TO DUNFORD FOR TURN LEFT INTO PRESIDENT SWART TURN RIGHT INTO DUNN ROAD AND ROAD TURN LEFT INTO PRESIDENT SWART TURN RIGHT INTO DUNN ROAD AND ROAD TURN LEFT INTO PRESIDENT SWART TURN RIGHT INTO DUNN ROAD AND ROAD TURN LEFT INTO DUNN ROAD AND ROAD ROAD TURN LEFT INTO DUNN ROAD AND ROAD ROAD ROAD ROAD ROAD ROAD ROAD ROA	ROAD AN OWE ROA OT63 OR P UKHULA OMMERCI R TURN RI FT INTO D ROAD AND	D) AND LEFT INTO FRANK BULL AND RIGHT INTO OLD MAIN ROAD, RCCEED TO COMMERCIAL ROAD AND TURN RIGHT THEN LEFT STREET TURN RIGHT INTO BIYELA STREET AND LEFT INTO AL ROAD OR TURN LEFT FROM NGWELEZANE INTO WESTERN GHT INTO MAIN ROAD R4 (ESHOWE ROAD) AND TURN LEFT INTO UNFORD ROAD AND TURN LEFT INTO GEMIN ROAD AND LEFT INTO TURN RIGHT INTO PRESIDENT SWART AND LEFT INTO MAIN ROAD



1)	Application Number: APP0140717	2)	Gazette Number: LGKZNG09-2022-JUN		
3)	Applicant: N MTHEMBU ID NO. 9905190860081 Association: NGWELEZANE TAXI ASSOCIATION	4)	Applicant Address: P O BOX 78372 EMPANGENI 3880		
5)	Existing Licence Holder: HR MTHEMBU ID NO. 6102205507088	6)	Existing Licence Holder Address: PO BOX 78372 EMPANGENI		
			3880		
7)	Type of application: RENEWAL AND DECEASED TRANSFER	8)	Operating Licence Number: LGKZN0703000962		
9)	Vehicle Type: MINIBUS	10)	1 X 13 (SEATED) + 0 (STANDING)		
11)	Region: KING CETSHWAYO				
12.1	2207XF2207W300052136 - NGWELEZANE TO RICHARDSBAY FROM NGWELEZANE INTO NGWELEZANE ROAD LEFT INTO TANNER AN GELEIRGANG AND TURN INTO ALLUMINA ALLE TO CHACKLINE TURN RIOR RIGHT INTO CBD AND RETURN PROCEED TO JOHN ROSS HIGHWAY ALKAN STRAND (BEACHES) AND RETURN.	IGHT INTO G	JIDEN GRACHT TURN LEFT INTO BULLION BOULAVARD TURN LEFT		
12.2	2207XF2207XF00052138 - CHARTER: FROM NGWELEZANE TAXI RANK TO DOWN OF PASSENGERS EN ROUTE.	O POINT WIT	HIN THE PROVINCE OF KZN ONLY. NO PICKING UP OR SETTING		
12.3	2207XF2207XE00057777 - NGWELEZANE TO NDABAYAKHE FROM NGWELEZANE INTO NGWELEZANE ROAD TURN RIGHT INTO (OLI NGWELEZANE HOSPITAL.	D N2) R102 T	JRN RIGHT INTO D1557 AND RETURN OR PROCEED TO		
12.4	2207XF2207XF00057778 - NGWELEZANE TO NQUTSHINI FROM NGWELEZANE INTO NGWELEZANE INTO THANDUYISE DRIVE OR MANGOSUTHU HIGHWAY TURN RIGHT).	MANGOSUT	HU HIGHWAY TURN LEFT INTO DI557 AND RETURN (IF		
12.5	2207XF2207UI00057779 - NGWELEZANE TO MATSHANA FROM NGWELEZANE INTO AMANGWE HIGHWAY PROCEED TO D880 AN	D RETURN O	R TURN LEFT INTO MADLEBE ROAD AND RETURN.		
12.6					
	FROM APPROVED TAXI RANK IN NGWELEZANE BY NGWELEZANE ROAD PICK UP AND DROP OF LEFT INTO INKANYAMBA DRIVE AT UMHLATHUZE VILLAGE PICK AND DROP LEFT INTO INGE AVENUE PICK AND DROP LEFT INTO INKANYAMBA DRIVE TURN RIGHT INTO MR66 WESTERN BYPASS PICK AND DROP TURN RIGHT INTO M34 ESHOWE ROAD TURN LEFT INTO MAXWELL STREET DROP OFF TURN RIGHT INTO M34 ESHOWE ROAD TURN LEFT INTO APOLO AVE PICK AND DROP TO PRESIDENT SWART AND RETURN.				
12.7	2207XF2207XJ00181463 - ALTERNATIVE.				
	FROM NGWELEZANE ROAD LEFT INTO INKANYAMBA DRIVE PICK AND TURN RIGHT INTO INKANYAMBA DRIVE PICK AND DRIVE TURN LEFT IN RIGHT INTO APPROVED TAXI RANK AND RETURN.				
12.8 2207XF2207XJ00181464 - NGWELEZANE TO EMPANGENI AND EMPANGENI FALTERNATIVE		NI RAIL			
	FROM NGWELEZANE ROAD TURN LEFT INTO DUNNFORD ROAD PICK A INTO WEIGHTMAN AVENUE TURN RIGHT INTO OXLAND STRAIGHT TO M RETURN.	ND DROP TU MAXWELL ST	RN LEFT INTO PRESIDENT SWART PICK UP AND DROP TURN RIGHT REET PICK AND DROP TURN LEFT INTO LOT63 DROP OFF AND		
12.9	2207XF2207XJ00181465 - NGWELEZANE TO EMPANGENI AND EMPANGE ALTERNATIVE.	ENI RAIL			
	FROM DUNNFORD ROAD TURN RIGHT INTO PRESIDENT SWART PICK A HOSPITAL ROAD PICK AND DROP TURN LEFT INTO UNION STREET PICI INTO MAXWELL STREET TURN RIGHT INTO LOT63 DROP OFF AND RET	K AND DROP	RN LEFT INTO PAUL AVENUE PICK AND DROP TURN LEFT INTO TURN RIGHT INTO COMMERCIAL ROAD PICK AND DROP TURN LEFT		
12.10	2207XF220BBU00181466 - NGWELEZANE TO ISIGISI.				
	FROM APPROVED TAXI RANK IN NGWELEZANE LEFT INTO EMANGWEN INKANYEZI ROAD PICK AND DROP TURN LEFT INTO MADLEBE ROAD PI				
12.11	2207XF2207XJ00052134 - NGWELEZANE TO EMPANGENI AND EMPANGE FROM NGWELEZANE INTO NGWELEZANE ROAD TURN LEFT INTO TANN TANNER ROAD AND TURN RIGHT THEN TURN LEFT INTO MAIN ROAD(E TURN RIGHT OXLAND ROAD TO MAXWELL ROAD AND TURN LEFT INTO INTO UNION STREET TO NPA (WAR MEMORIAL HOSPITAL) AND LEFT IN MAXWELL STREET AND TURN LEFT INTO SMITH STREET AND RIGHT TO BYPASS MR 166 (MELMOTH ROAD) AND PROCEED TO UKHULA STREET MAXWELL STREET AND RETURN OR FROM NGWELEZANE ROAD TURN SIGMA CRESCENT PROCEED TO GEMIN ROAD TURN LEFT TO UNFOR OR TURN LEFT INTO PRESIDENT SWART TURN RIGHT INTO DUNN ROA	IER ROAD AN SHOWE ROA LOT63 OR P TO UKHULA COMMERC OR TURN R LEFT INTO D D ROAD AND	D) AND LEFT INTO FRANK BULL AND RIGHT INTO OLD MAIN ROAD, ROCEED TO COMMERCIAL ROAD AND TURN RIGHT THEN LEFT STREET TURN RIGHT INTO BIYELA STREET AND LEFT INTO AL ROAD OR TURN LEFT FROM NGWELEZANE INTO WESTERN GHT INTO MAIN ROAD R34 (ESHOWE ROAD) AND TURN LEFT INTO UNFORD ROAD AND TURN LEFT INTO JUNFORD ROAD AND TURN LEFT INTO INTO RIGHT INTO PRESIDENT SWART AND LEFT INTO MAIN ROAD		
12.12	2207XF2207XJ00052135 - NGWELEZANE TO KWADLANGWEZWA FROM NGWELEZANE INTO NGWELEZANE ROAD TURN RIGHT INTO (OLI	D N3) R102 T	JRN RIGHT INTO UNIVERSITY PARK AND RETURN.		



LGKZNG09-2022-JUN

REGION: ALL

1)	Application Number: APP0140718	2)	Gazette Number: LGKZNG09-2022-JUN
3)	Applicant: N MTHEMBU ID NO. 9905190860081 Association: NGWELEZANE TAXI ASSOCIATION	4)	Applicant Address: P O BOX 78372 EMPANGENI 3880
5)	Existing Licence Holder: HR MTHEMBU ID NO. 6102205507088	6)	Existing Licence Holder Address: PO BOX 78372 EMPANGENI
7\	Type of application: RENEWAL AND DECEASED TRANSFER	8)	3880 Operating Licence Number: LGKZN0703000652
7) 9)	Vehicle Type: MINIBUS	o) 10)	1 X 15 (SEATED) + 0 (STANDING)
11)	Region: KING CETSHWAYO	10)	TX TO (CENTED) : O (CTANDING)
12.1	2207XF2207W300052136 - NGWELEZANE TO RICHARDSBAY FROM NGWELEZANE INTO NGWELEZANE ROAD LEFT INTO TANNER AND R GELEIRGANG AND TURN INTO ALLUMINA ALLE TO CHACKLINE TURN RIGHT OR RIGHT INTO CBD AND RETURN PROCED TO JOHN ROSS HIGHWAY BY ALKAN STRAND (BEACHES) AND RETURN.	INTO G	UIDEN GRACHT TURN LEFT INTO BULLION BOULAVARD TURN LEFT
12.2	2207XF2207XE00057777 - NGWELEZANE TO NDABAYAKHE FROM NGWELEZANE INTO NGWELEZANE ROAD TURN RIGHT INTO (OLD N2 NGWELEZANE HOSPITAL.) R102 T	URN RIGHT INTO D1557 AND RETURN OR PROCEED TO
12.3	2207XF2207XF00057778 - NGWELEZANE TO NQUTSHINI FROM NGWELEZANE INTO NGWELEZANE INTO THANDUYISE DRIVE OR MANGOSUTHU HIGHWAY TURN LEFT INTO DI557 AND RETURN (IF MANGOSUTHU HIGHWAY TURN RIGHT).		
12.4	2207XF2207UI00057779 - NGWELEZANE TO MATSHANA FROM NGWELEZANE INTO AMANGWE HIGHWAY PROCEED TO D880 AND RE	TURN C	R TURN LEFT INTO MADLEBE ROAD AND RETURN.
12.5	2207XF2207XJ00181460 - NGWELEZANE TO EMPANGENI AND EMPANGENI F	RAIL.	
	FROM APPROVED TAXI RANK IN NGWELEZANE BY NGWELEZANE ROAD PICK UP AND DROP OF LEFT INTO INKANYAMBA DRIVE AT UMHLATHUZE VILLAGE PICK AND DROP LEFT INTO INQE AVENUE PICK AND DROP LEFT INTO INKANYAMBA DRIVE TURN RIGHT INTO MR66 WESTERN BYPASS PICK AND DROP TURN RIGHT INTO R34 ESHOWE ROAD TURN LEFT INTO MAXWELL STREET DROP OFF TURN RIGHT INTO R34 ESHOWE ROAD TURN LEFT INTO WEIGHTMAN AVENUE PICK AND DROP TURN LEFT INTO APOLO AVE PICK AND DROP TO PRESIDENT SWART AND RETURN.		
12.6	2207XF2207XJ00181463 - ALTERNATIVE.		
	FROM NGWELEZANE ROAD LEFT INTO INKANYAMBA DRIVE PICK AND DROP LEFT INTO INQE AVENUE AT UMHLATHUZE VILLAGE PICK AND DROP TURN RIGHT INTO INKANYAMBA DRIVE PICK AND DRIVE TURN LEFT INTO NGWELEZANE ROAD PICK AND DROP TURN LEFT INTO TANNER ROAD TURN RIGHT INTO APPROVED TAXI RANK AND RETURN.		
12.7	2207XF2207XJ00181464 - NGWELEZANE TO EMPANGENI AND EMPANGENI FALTERNATIVE	RAIL	
	FROM NGWELEZANE ROAD TURN LEFT INTO DUNNFORD ROAD PICK AND I INTO WEIGHTMAN AVENUE TURN RIGHT INTO OXLAND STRAIGHT TO MAXV RETURN.	OROP TU VELL ST	IRN LEFT INTO PRESIDENT SWART PICK UP AND DROP TURN RIGHT REET PICK AND DROP TURN LEFT INTO LOT63 DROP OFF AND
12.8	2207XF2207XJ00181465 - NGWELEZANE TO EMPANGENI AND EMPANGENI FALTERNATIVE.	RAIL	
	FROM DUNNFORD ROAD TURN RIGHT INTO PRESIDENT SWART PICK AND I HOSPITAL ROAD PICK AND DROP TURN LEFT INTO UNION STREET PICK AN INTO MAXWELL STREET TURN RIGHT INTO LOT63 DROP OFF AND RETURN	D DROP	
12.9	2207XF220BBU00181466 - NGWELEZANE TO ISIGISI.		
	FROM APPROVED TAXI RANK IN NGWELEZANE LEFT INTO EMANGWENI HIG INKANYEZI ROAD PICK AND DROP TURN LEFT INTO MADLEBE ROAD PICK A	ND DRC	
12.10	2207XF2207XJ00052134 - NGWELEZANE TO EMPANGENI AND EMPANGENI FROM NGWELEZANE INTO NGWELEZANE ROAD TURN LEFT INTO TANNER I TANNER ROAD AND TURN RIGHT THEN TURN LEFT INTO MAIN ROAD(ESHO TURN RIGHT OXLAND ROAD TO MAXWELL ROAD AND TURN LEFT INTO LOT INTO UNION STREET TO NPA (WAR MEMORIAL HOSPITAL) AND LEFT INTO LOT INTO UNION STREET TO NPA (WAR MEMORIAL HOSPITAL) AND LEFT INTO LOT BYPASS MR 166 (MELMOTH ROAD) AND PROCEED TO UKHULA STREET OR MAXWELL STREET AND RETURN OR FROM NGWELEZANE ROAD TURN LEF SIGMA CRESCENT PROCEED TO GEMIN ROAD TURN LEFT TO DUNFORD ROR TURN LEFT INTO PRESIDENT SWART TURN RIGHT INTO DUNN ROAD AND ROAD TURN LEFT INTO DUNN ROAD AND ROAD TURN LEFT TO DUNN ROAD TURN ROA	ROAD AI WE ROA 63 OR F JKHULA MMERC TURN R T INTO I DAD ANI	D) AND LEFT INTO FRANK BULL AND RIGHT INTO OLD MAIN ROAD, ROCEED TO COMMERCIAL ROAD AND TURN RIGHT THEN LEFT STREET TURN RIGHT INTO BIYELA STREET AND LEFT INTO IAL ROAD OR TURN LEFT FROM NGWELEZANE INTO WESTERN IGHT INTO MAIN ROAD R34 (ESHOWE ROAD) AND TURN LEFT INTO UNFORD ROAD AND TURN LEFT INTO SEMIN ROAD AND LEFT INTO UNFORD ROAD AND TURN LEFT INTO YUNFORD ROAD AND TURN LEFT INTO YUNFORD ROAD AND TURN LEFT INTO YUNFORD RIGHT INTO PRESIDENT SWART AND LEFT INTO MAIN ROAD
12.11	2207XF2207XJ00052135 - NGWELEZANE TO KWADLANGWEZWA FROM NGWELEZANE INTO NGWELEZANE ROAD TURN RIGHT INTO (OLD N3) R102 T	URN RIGHT INTO UNIVERSITY PARK AND RETURN.
			-



	A II 4I Al A DD04 40707		0#- Novel 01/7N000 0000 N
1)	Application Number: APP0140727	2)	Gazette Number: LGKZNG09-2022-JUN
3)	Applicant: MH ZULU ID NO. 7411275479089	4)	Applicant Address: P O BOX 520
	Association: IKHWEZI LOCAL AND LONG DISTANCE TA		PONGOLA
	F. C. II. NOTABBUOARIE		3170
5)	Existing Licence Holder: NOT APPLICABLE ID NO. NOT APPLICABLE	6)	Existing Licence Holder Address: NOT APPLICABLE
	IS NOT ALL FLOADED		NOTAL EIGNBEE
7)	Type of application: RENEWAL AND COV AND INCREASE IN CARRYING CAPACITY	8)	Operating Licence Number: LGKZN0803000937
9)	Vehicle Type: MIDIBUS	10)	1 X 22 (SEATED) + 0 (STANDING)
11)	Region: ZULULAND	10,	= (===, = (==,
12.1	2100HB2100HB00052390 - PONGOLA TO ONVERWACHT		
12.1			
	FROM PONGOLA TAXI RANK, TURN LEFT JOIN NAUDE STREET, TURN RIGH	T TO ON	VERWACHT AND RETURN.
12.2	2100HB2100HB00052391 - PONGOLA TO PONGOLA SUGAR MILL		
	FROM PONGOLA TAXI RANK, TURN LEFT JOIN N2, PROCEED AND TURN RIG	HT TO F	ONGOLA SUGAR MILL AND RETURN.
12.3	2100HB2100HB00052392 - PONGOLA TO KWANGWANASE		
	FROM PONGOLA TAXI RANK, JOIN Nº TO GOLELA CROSSING, TURN LEFT P		
	TURN LEFT JOIN N2, PROCEED TO INKONKONI CROSSING (JOZINI TURN OF PROCEED TO KWASKIIEMELELE CROSS, TURN RIGHT INTO MANGUZI ROAI		
12.4	2100HB22076I10052393 - PONGOLA TO NONGOMA	37111011	COLLED HATO KNOWN CE TOUR VARIANTE TELEVISION.
		00EED 1	O MA OLIDILI TOMBI AND DROOFED TO NONCOMA TOWALAND
	FROM PONGOLA TAXI RANK, TURN LEFT INTO N2 AND RIGHT INTO R66, PROPROCEED INTO ULUNDI CITY COMPLEX TAXI RANK AND RETURN.	JCEED I	O MAGUDU TOWN AND PROCEED TO NONGOMA TOWN AND
12.5	2100HB2100M110052394 - PONGOLA TO VRYHEID		
	FROM PONGOLA TAXI RANK TURN LEFT INTO N2 AND RIGHT TO R66, PROC		
	VRYHEID, R69, TURN INTO CHURCH STREET IN VRYHEID, TURN RIGHT INTO VRYHEID TAXI RANK AND RETURN.	O CICIL E	MME STREET, TURN LEFT INTO UTRECHT STREET AND PROCEED
12.6	2100HB2100F510052396 - PONGOLA TO NEWCASTLE		
	EDOM DONOGLA TAVI DANIK TUDNI DIQUIT INTO AD DDOGED AND TUDNI L	101	COMMONDALE BOAR THRALLEST INTO MO TO
	FROM PONGOLA TAXI RANK, TURN RIGHT INTO N2, PROCEED AND TURN LI PAULPIETTERSBURG, MPEVANE, BLOEDRIVER, TURN RIGHT INTO R34, PR	OCEED /	ND TURN LEFT TO UTRECHT, JOIN MADADENI ROAD, PROCEED TO
	N11, TURN RIGHT INTO NEWCASTLE TAXI RANK AND RETURN.		
12.7	2100HB2100H310052397 - PONGOLA TO PIETERMARITZBURG		
	FROM PONGOLA TAXI RANK, TURN RIGHT INTO NZ, PROCEED TO COMMON		
	BLOODRIVER, DUNDEE, JOIN R68 AND PROCEED TO N11, TURN LEFT INTO PROCEED TO ESTCOURT. MOOIRIVER, HOWICK, PROCEED AND TURN OFF		
	PIETERMARITZBURG CITY AND PROCEED TO CHURCH STREET AND RETU	RN.	
12.8	2207WK2100HB00052389 - NCONTSHANE TO PONGOLA.		
	FROM NCOTSHANE TAXI RANK B TURN RIGHT TO P343, PROCEED TO ONVE	RWACH	T ROAD, AND TURN RIGHT PROCEED TO NAUDE STREET; TURN
	RIGHT INTO PONGOLA TAXI RANK AND RETURN.		
12.9	2100HB21004R10052395 - PONGOLA TO DURBAN		
	FROM PONGOLA TAXI RANK, TURN RIGHT INTO AND ALONG N2, TO GOGEL		
	THE N2 AT MOUNT EDGECOMBE, JOIN AND PROCEED ALONG F67, TURN RI FIRST ROBOTS, PROCEED TO UMGENI ROAD AND TURN RIGHT TO DURBAI		
12.10	KZNNRCBC601NS122779 - PONGOLA TO PONGOLA (NTUMBANE)		
	DESCRIPTION: PONGOLA TO PONGOLA (NTUMBANÈ) FROM PONGOLA TAX DROP OFF, PROCEED WITH N2 TO KWALUBISI PICK UP AND DROP OFF, PR		
	TO ITSHELEJUBA PICK UP AND DROOP OFF, CONTINUE WITH N2, LEAVE N	12 AND T	URN LEFT TO D1867, PROCEED TO BELGRADE PICK UP AND
	DROOP OFF, CONTINUE WITH D1867 TO KHIPHUNYAWO PICK UP AND DROI PROCEED TO KWAMASHAYA TAXI RANK AND RETURN WITH THE SAME RO	OFF, C	ONTINUE WITH DL867, LEAVE D1867 AND TURN LEFT TO DL869
	THOOLED TO MYAINAGHATA TAXITANIN AND RETURN WITH THE SAME RO	UIL.	



1)	Application Number: APP0140743	2)	Gazette Number: LGKZNG09-2022-JUN
3)	Applicant: SE THWALA ID NO. 5710155841082 Association: ZAMOKUHLE TAXI ASSOCIATION (PAULPIETERS)	4)	Applicant Address: P O BOX 373 PAULPIETERSBURG KWAZULU-NATAL 3180
5)	Existing Licence Holder: NOT APPLICABLE ID NO. NOT APPLICABLE	6)	Existing Licence Holder Address: NOT APPLICABLE
7)	Type of application: NEW OPERATING LICENCE	8)	Operating Licence Number: LGKZN0303000891
9)	Vehicle Type: MINIBUS	10)	1 X 15 (SEATED) + 0 (STANDING)
11)	Region: UTHUKELA		
12.1	2207J82100GN00052995 - LUNERBURG TO PAULPIETERSBURG FROM APPROVED TAXI RANK AT LUNERBURG TO APPROVED TAXI IN PAUL MIDDLE STREET, TURN LEFT STRAIGHT TO KRUGER STREET, STRAIGHT IN		
12.2	2207J82100GN00052998 - LUTHILUNYE TO PAULPIETERSBURG FROM APPROVED TAXI RANK AT LUNTHILUNYE TO APPROVED TAXI RANK RIGHT TO MIDDLE STREET, TURN LEFT STRAIGHT TO KRUGER STREET, ST		
12.3	2100GN2100F510052999 - FROM PAULPIETTERSBURG TO NEWCASTLE FROM PAULPIETTERSBURG TAXI RANK AT KRUGER STREET, TURN RIGHT STREET, JOIN R33, STRAIGHT ON WITH R33, TURN RIGHT TO R34, PASS OS PASSENGERS, STRAIGHT WITH VOORTREKKER STREET, TURN LEFT WITH NEWCASTLE TAXI RANK, DROP AND PICK PASSENGERS.	IZWENI, A	AND DROP PASSENGERS, PASS MADADENI AND DROP
12.4	2100GN21004R10053000 - PAULPIETTERSBURG TO DURBAN FROM PAULPIETTERSBURG TAXI RANK AT KRUGER STREET TO DURBAN, TLEFT TO HIGH STREET TO JOIN R33, PASS STILWATER, STRAIGHT INTO R3 PASSENGERS, PASS TUGELA FERRY TAXI RANK AND DROP PASSENGERS, STRAIGHT INTO THE RANK AND DROP PASSENGERS PASS COLENSO STRE PASSENGERS, PASS PETEREMARITZBURG AND DROP PASSENGERS, PASS AND R102, PASS NORTH COAST, STRAIGHT TO ALICE STREET, TURN LEFT INTO NEW DURBAN STATION, DROP AND PICK PASSENGERS.	TO DUN PASS CO EET INTO MARIAN	DEE, TURN RIGHT INTO R33, PASS POMEROY AND DROP DLENSO ROAD INTO R4, TURN LEFT R33 INTO COKEY STREET, R4, TURN LEFT R33, THROUGH TO NEW HANOVER AND DROP HILL TOLL PLAZA, INTO B3, STRAIGHT TO DURBAN PASS N3 OR M4
12.5	2207J92207J900052972 - BILANYONI TO PAULPIETERSBURG. FROM PIENSRAND ROAD P271, VIA NGWANYA, TURN LEFT TO JOINR3, STF INTO KRUGER STREET RIGHT INTO TAXI RANK, PICK AND DROP PASSENGI		NTO MARK STREET, TURN LEFT INTO HIGH STREET, TURN LEFT
12.6	2207J92207J900052976 - APPROVED TAXI RANK AT LUJOJWANA TO APPRO	VED TAX	RANK IN PAULPIETTERSBURG.
	FROM LUJOJWANA, PIENSRAND ROAD P271, TURN LEFT TO JOIN R33, STRARIGHT INTO THE TAXI RANK, DROP AND PICK PASSENGERS.	AIGHT IN	TO MARK STREET, TURN LEFT INTO JOUBERT STREET, TURN
12.7	2207J92207J900052969 - BHADENI TO PAULPIETERSBURG FROM PIENSRAND ROAD P271, TURN LEFT INTO HIGH STREET, TURN LEFT PASSENGERS.	INTO KR	UGER STREET INTO THE TAXI RANK, PICK AND DROP
	FROM PIENSRAND ROAD P271, TURN LEFT TO JOIN R33, STRAIGHT TO MAR STREET, TURN RIGHT INTO THE TAXI RANK AT KRUGER STREET, DROP AN		
12.8	2207J92207J900052970 - MDWADLAZA TO PAULPIETERSBURG FROM MDWADLAZA INTO PIENSRAND P271,TURN LEFT TO JOIN R33, STRAI	GHT INTO	D MARK STREET TURN INTO JOUBERT
12.9	2207J92207J900052973 - DUMBE TO PAULPIETERSBURG FROM DUMBE LOCATION TURN RIGHT TO JOIN R33, STRAIGHT INTO MARK STREET, RIGHT INTO THE TAXI RANK, PICK AND DROP PASSENGERS	STREET,	TURN LEFT INTO HIGH STREET, TURN LEFT INTO KRUGER
12.10	2207J92207J900052974 - NKEMBENI TO PAULPIETERSBURG FROM APPROVED TAXI RANK AT NKEMBENI TO APPROVED TAXI RANK IN F FROM PIENSRAND ROAD P271 TURN LEFT TO JOIN PAULPIETERSBURG FR STRAIGHT INTO MARK STREET, TURN INTO HIGH STREET, TURN LEFT INTO PASSENGERS	OM THOI	AKELE JOIN PIENSRAND ROAD P271, TURN LEFT TO JOIN R33,
	FROM PIENSRAND ROAD P271, TURN LEFT TO JOIN R33, STRAIGHT TO MAF TURN RIGHT INTO THE TAXI RANK, PICK AND DROP PASSENGERS	RK STREI	ET, TURN INTO JOUBERT STREET, TURN RIGHT INTO KERK STREET
12.11	2207J92207J900052975 - LONGRIDGE TO PAULPIETERSBURG FROM APPROVED TAXI RANK AT LONGRIDGE TURN LEFT TO JOIN 183, STR INTO KRUGER STREET, STRAIGHT INTO THE RANK, DROP AND PICK PASSE		D PAULPIETTERSBURG, TURN LEFT TO HIGH STREET, TURN RIGHT
12.12	2207J92207J900052977 - MANGOSUTHU TO PAULPIETERSBURG FROM MANGOSUTHU INTO PIENSRANS ROAD P271, TURN LEFT TO R33, ST INTO TAXI RANK, DROP AND PICK PASSENGERS	RAIGHT I	NTO MARK STREET, TURN INTO JOUBERT STREET, TURN RIGHT
12.13	2207J92207J900052978 - OPHUZANE TO PAULPIETERSBURG FROM OPHUZANE, JOIN PIENSRAND ROAD P271, TURN LEFT TO JOIN R33, INTO KERK STREET, TURN RIGHT INTO THE TAXI RANK, DROP AND PICK PA		
12.14	2207J92207J900052979 - THOLAKELE TO PAULPIETERSBURG FROM APPROVED TAXI RANK IN THOLAKELE, JOIN PIENSRAND ROAD P271 HIGH STREET, TURN LEFT INTO KRUGER STREET, INTO THE RANK, PICK AI		
12.15	2207J92207J900052980 - UBIVANYANA TO PAULPIETERSBURG FROM UBIVANYANA TURN LEFT TO JOIN R33, STRAIGHT TO PAULPIETTERS STRAIGHT INTO THE RANK, PICK AND DROP PASSENGERS	BURG, T	JRN LEFT TO HIGH STREET, TURN RIGHT INTO KRUGER STREET,
12.16	2207J92207J900052981 - KLEMPSLUST TO PAULPIETERSBURG FROM APPROVED TAXI RANK KLEMPSLUST TURN LEFT TO JOIN R3, STRAI INTO KRUGER STREET, STRAIGHT INTO THE RANK, DROP AND PICK PASSE		PAULPIETTERSBURG, TURN LEFT TO HIGH STREET, TURN RIGHT



LGKZNG09-2022-JUN REGION: ALL

| 12.17 | 2100GN2207J510055221 - PAULPIETERSBURG TO VRYHEID

FROM TAXI RANK PAULPIETERSBURG TO VRYHEID, STRAIGHT TO NATAL SPAR, TURN RIGHT INTO B3, RIGHT INTO TAXI RANK IN VRYHEID.



1)	Application Number: APP0140754	2)	Gazette Number: LGKZNG09-2022-JUN	
3)	Applicant: LN MHLAMBI	4)	Applicant Address:	
'	ID NO. 6601011361085	-,	P.O BOX 50266	
	Association: OSIZWENI UTRECHT B.TAXI ASSOCIATION		OSIZWENI 2952	
5)	Existing Licence Holder: MS MHLAMBI	6)	Existing Licence Holder Address:	
	ID NO. 5302195487082		P O BOX 50266 OSIZWENI	
			KWAZULU NATAL	
			2952	
7)	Type of application: DECEASED TRANSFER	8)	Operating Licence Number: LGKZN0103000271	
1 '	Vehicle Type: MINIBUS	10)	1 X 15 (SEATED) + 0 (STANDING)	
11)	Region: AMAJUBA			
12.1	2100F521005B10047394 - NEWCASTLE TO NONGOMA			
	FROM NEWCASTLE TAXI RANK, LEFT KIRKLAND, RIGHT ALLEN STREET, LEI NONGOMA TAXI RANK AND RETURN.	FT N11, F	RIGHT MR483, RIGHT R34 LEFT R33 ONTO R69 RIGHT INTO R618 TO	
12.2	2202BQ2207BP10189241 - NEWCASTLE TO DUNDEE			
	FROM NEWCASTLE TAXI RANK, LEFT KIRKLAND, RIGHT ALLEN STREET, RIC	SHT NI 1,	LEFT R621 LEFT R68 TO DUNDEE TAXI RANK AND RETURN	
12.3	2100F521003Q10047402 - UTRECHT TO NEWCASTLE			
	FROM UTRECHT TAXI RANK INTO R34, INTO MR483, INTO N11, INTO ALLEN S RANK IN NEWCASTLE.	STREET,	RIGHT INTO VOORTREKKER STREET TO TERMINAS STREET TAXI	
12.4	2202BS2100F600047418 - OSIZWENI TOP RANK P209 TO KWA-MDAKANE TAX	KI RANK		
	FROM OSIZWENI TOP RANK P209 ROAD TO KWA-MDAKANE TAXI RANK AND	RETUR	N.	
12.5	2202BS2100F500047422 - OSIZWENI HIGH SCHOOL OE27 TO NEWCASTLE (TERMINUS STREET TAXI RANK)			
	FROM OSIZWENI HIGH SCHOOL OE27 STREET, TURN RIGHT OE1 STREET, L TURN LEFT INTO MR483, RIGHT INTO ALBERT WESSELS STREET, TURN RIG			
	VOORTREKKER STREET, RIGHT TO TERMINUS STREET TAXI RANK NEWCA	STLE AN	ID RETURN.	
12.6	2202BQ2206LS10189243 - NEWCASTLE TO DURBAN			
	FROM NEWCASTLE TAXI RANK TURN LEFT INTO KIRKLAND THEN TURNS R INTO N3 THEN TURNS LEFT INTO ALICE STREET THEN TURNS LEFT INTO A RANK AND RETURN.			
12.7	2202BQ22076I10189247 - NEWCASTLE TO NONGOMA			
	FROM NEWCASTLE TAXI RANK TURN LEFT INTO KIRKLAND THEN TURNS R INTO MR483 THEN TURNS RIGHT INTO R34 THEN TURNS LEFT INTO R33 THAND RETURN.			
12.8	2202BQ2207J810189248 - NEWCASTLE TO PAULPIETERSBURG			
	FROM NEWCASTLE TAXI RANK TURN LEFT INTO KIRKLAND THEN TURNS R MR483 THEN TURN RIGHT INTO R34 THEN TURN LEFT INTO R33 THEN TURN			
12.9	2202BQ2202BQ00189240 - UTRECHT TO NEWCASTLE			
	FROM UTRECHT TAXI RANK INTO R34 THEN INTO MR483 THEN INTO N11 TH TO TERMINAS STREET TAXI RANK IN NEWCASTLE.	EN INTO	ALLEN STREET THEN RIGHT INTO VOORTREKKER STREET THEN	
12.10	2202BQ2207GY10189245 - NEWCASTLE TO NQUTHU			
	FROM NEWCASTLE TAXI RANK TURN LEFT INTO KIRKLAND THEN TURNS R INTO MR483 THEN TURNS RIGHT INTO R34 ONTO NKANDE ROAD TO NQUTI			
12.11	2202BQ2207XJ10189246 - NEWCASTLE TO EMPANGENI			
	FROM NEWCASTLE TAXI RANK, TURN LEFT INTO KIRKLAND STREET THEN RIGHT INTO MR483 THEN TURN RIGHT INTO R34 THEN TO THE TAXI RANK I			
12.12	2100F521004P10047400 - NEWCASTLE TO PIETERMARITZBURG			
	FROM NEWCASTLE TAXI RANK, LEFT KIRKLAND, RIGHT ALLEN STREET, RIG PIETERMARITZBURG TAXI RANK AND RETURN.	GHT NI 1,	LEFT INTO N3 RIGHT INTO CHURCH STREET TO	
12.13	KZPRERC2794629 - NEWCASTLE TAXI RANK TO VEREENIGING TAXI RANK () FROM NEWCASTLE TAXI RANK IN TERMINUS STREET PROCEED STRAIGHT INTO ALLEN STREET TURN LEFT INTO RS4 TURN LEFT INTO GENERAL HER	INTO V	OORTREKKER STREET TURN LEFT INTO KIRKLAND TURN RIGHT	
	VEREENIGING (ORANGE VAAL) TAXI RANK AND RETURN.			
12.14	KZPRERC2794678 - NEWCASTLE TAXI RANK TO ERMELO TAXI RANK (ROUT FROM NEWCASTLE TAXI RANK IN TERMINUS STREET PROCEED STRAIGHT INTO ALLEN STREET TURN LEFT ONTO N11 ROAD TO JOIN VOLKRUST ENTEN N11 ROAD TO ERMELO WITH KIRKLAND STREET TURN RIGHT INTO JOUBER STREET INTO APPROVED TAXI RANK IN ERMELO AND RETURN.	INTO VO	DORTREKKER STREET TURN LEFT INTO KIRKLAND TURN RIGHT DLKRUST WITH LAINGSNEK STREET AMERSFOORT ENTER WITH	
12.15	KZPRERC2794727 - NEWCASTLE TAXI RANK TO PIET RETIEF TAXI RANK (ROFROM NEWCASTLE TAXI RANK IN TERMINUS STREET PROCEED STRAIGHT INTO ALLEN STREET TURN LEFT TO M11 PASS CHARLESTOWN INTO LANGS TOWNSHIP INTO VAN RIEBIEK STREET AT WAKKERSTROOM TURN LEFT TO STREET AT PIET RETIEF TURN RIGHT TO ZUIDEND STREET TURN LEFT INTO STREET AT PIET RETIEF TURN RIGHT TO ZUIDEND STREET TURN LEFT INTO STREET TURN LEFT INTO STREET TURN LEFT INTO ZUIDEND STREET ZURN ZUIDEND ZUI	INTO VO SNEK ST O KRUGE	DOŘTREKKER STREET TURN LEFT INTO KIRKLAND TURN RIGHT REET AT VOLKRUST, TURN RIGHT INTO 1843 PASS VUKUZAKHE IR STREET INTO 1843 PASS DURKES DROP (MAPOLA) INTO KERK	
	•			



12.16	KZPRERC2794776 - NEWCASTLE TAXI RANK TO SECUNDA (ROUTE NO49) FROM NEWCASTLE TAXI RANK IN TERMINUS STREET LEFT KIRKLAND STREET TURN LEFT ALLEN STREET LEFT JOINING N11 PROCEED STRAIGHT PASS STANDERTON PROCEED STRAIGHT TURN LEFT R23 RIGHT INTO R546 TURN RIGHT TO A LUTHULI STREET SOEKODIBENG STREET TO SECUNDA TAXI RANK AND RETURN.
12.17	KZPRERC2794825 - NEWCASTLE TAXI RANK TO LADYSMITH TAXI RANK (ROUTE NO56) FROM NEWCASTLE TAXI RANK IN TERMINUS STREET PROCEED STRAIGHT INTO VOORTREKKER STREET TURN LEFT INTO KIRKLAND TURN RIGHT INTO ALLEN STREET TURN RIGHT INTO AIT TURN RIGHT ONTO CROWSHOW STREET TURN LEFT INTO ALEXANDRA STREET TURN RIGHT INTO FORBES STREET TURN RIGHT INTO QUEEN STREET INTO APPROVED TAXI RANK IN LADYSMITH AND RETURN.
12.18	KZPRERC2794874 - NEWCASTLE TAXI RANK TO FRANKFORT TAXI RANK (ROUTE NO58) FROM NEWCASTLE TAXI RANK IN TERMINUS STREET PROCEED STRAIGHT INTO VOORTREKKER STREET TURN LEFT INTO KIRKLAND TURN RIGHT INTO ALLEN STREET TURN LEFT INTO R34 TURN RIGHT INTO R103 TURN LEFT INTO R34 ENTER WITH BACK STREET IN FRANKFORT TURN RIGHT INTO NAMAHADI STREET INTO APPROVED TAXI RANK IN FRANKFORT AND RETURN.
12.19	KZPRERC2794923 - NEWCASTLE TAXI RANK TO ULUNDI TAXI RANK (ROUTE NO59) FROM NEWCASTLE TAXI RANK IN TERMINUS STREET PROCEED STRAIGHT INTO VOORTREKKER STREET TURN LEFT INTO KIRKLAND STREET TURN RIGHT INTO ALLEN STREET LEFT INTO M1 TURN RIGHT TO JOIN P483 TURN RIGHT INTO R34 TURN LEFT AT BLOOD RIVER INTO R34 TOWARDS STILLWATER CONTINUE TOWARDS VRYHEID AND TURN RIGHT TO JOIN MEL MOTH ROAD LEFT INTO ULUNDI TURN OFF PROCEED UNTIL ULUNDI TAXI RANK AND RETURN.
12.20	KZPRERC2794972 - UTRECHT TAXI RANK TO PARK CITY (JHB) TAXI RANK (ROUTE NO57) FROM UTRECHT TAXI RANK TO HOOG STREET RIGHT VAN ROYEN STREET LEFT VOOR STREET RIGHT R84 MEMEL ROAD PROCEED AND JOIN N3 TURN LEFT TO JOHANNESBURG INTO M2 WEST OFF RAMP LEFT HARROW ROAD LEFT MOSLEY STREET 6 RIGHT END STREET LEFT JOBBE STREET INTO VAN WELLEIGH LEFT PLEIN STREET RIGHT RISSIK STREET RIGHT BEVIER STREET LEFT WANDERER LEFT TO PARK CITY TAXI RANK AND RETURN.
12.21	KZPRERC2795070 - UTRECHT TAXI RANK TO BARAGWANETH TAXI RANK (ROUTE NO60) FROM UTRECHT TAXI RANK HOOK STREET TURN RIGHT TO VAN ROYEN STREET TURN LEFT VOOR STREET TURN RIGHT TO 84 TURN RIGHT TO N11 INTO VOLKSRUST TURN LEFT ADELAIDE TAMBO TURN RIGHT R3 LEFT ONTO N3 LEFT INTO M2 WEST TURN LEFT INTO M1 SOUTH ONTO VAN DER BYL PARK/SOWETO (131) FOLLOW 115A SOWETO ROUTE BARAGWANETH TAXI RANK AND RETURN.
12.22	KZPRERC2795119 - UTRECHT TAXI RANK TO VEREENIGING TAXI RANK (ROUTE NO66) FROM UTRECHT TAXI RANK HOOK STREET TURN RIGHT TO VAN ROYEN STREET TURN LEFT VOOR STREET TURN RIGHT TO 84 TURN RIGHT TO N11 TURN RIGHT R34 RIGHT R103 TURN R61 TURN RIGHT INTO N3 TURN LEFT R54 TO VEREENIGING INTO GENERAL HERTZOG STREET TURN LEFT TO UNION STREET TURN LEFT TO VEREENIGING (ORANGE VAAL TAXI RANK) AND RETURN.
12.23	KZPRERC2795168 - UTRECHT TAXI RANK TO WITBANK TAXI RANK (ROUTE NO67) FROM UTRECHT TAXI RANK HOOK STREET TURN RIGHT TO VAN ROYEN STREET TURN LEFT VOOR STREET TURN RIGHT TO B4 TURN RIGHT TO N11 AMERSFOORT SCHOENING STREET TURN LEFT TO SYBRAND VAN NIEKERK STREET R9 TO MARGEZON R39 TURN RIGHT TO R17 TURN LEFT TO R39 TO BETHEL R545 CHURCH STREET TURN RIGHT WITH CLER STREET TURN LEFT TO PROVINCIAL ROAD TURN RIGHT TO VOORTREKKER STREET TURN LEFT TO EADIE STREET TO WITBANK TAXI RANK AND RETURN.
12.24	KZPRERC2795021 - UTRECHT TAXI RANK TO FRANKFORT TAXI RANK (ROUTE NO68) UTRECHT TAXI RANK HOOG STREET TURN RIGHT TO VAN ROOYEN STREET TURN LEFT VOOR STREET TURN RIGHT 184 TURN LEFT N11 RIGHT R34 TURN RIGHT TO R103 TURN LEFT INTO R34 WITH BACK STREET IN FRANKFORT TURN RIGHT INTO NAMAHADI STREET INTO APPROVED TAXI RANK IN FRANKFORT AND RETURN.



1) Application Number: APP0140756 2) Gazette Number: LGKZNG09-2022-JUN 3) Applicant: LN MHLAMBI ID NO. 6601011361085 Association: OSIZWENI UTRECHT B.TAXI ASSOCIATION 4) Applicant Address: P.O BOX 50266 OSIZWENI 2952 5) Existing Licence Holder: MS MHLAMBI ID NO. 5302195487082 6) Existing Licence Holder Address: P O BOX 50266 OSIZWENI KWAZULU NATAL 7) Type of application: DECEASED TRANSFER 8) Operating Licence Number: LGKZN01036 9) Vehicle Type: MINIBUS 10) 1 X 15 (SEATED) + 0 (STANDING)					
ID NO. 6601011361085 Association: OSIZWENI UTRECHT B.TAXI ASSOCIATION 5) Existing Licence Holder: MS MHLAMBI ID NO. 5302195487082 6) Existing Licence Holder Address: P O BOX 50266 OSIZWENI KWAZULU NATAL 2952 7) Type of application: DECEASED TRANSFER 8) Operating Licence Number: LGKZN01036					
Association: OSIZWENI UTRECHT B.TAXI ASSOCIATION 5) Existing Licence Holder: MS MHLAMBI 1D NO. 5302195487082 6) Existing Licence Holder Address: P O BOX 50266 OSIZWENI KWAZULU NATAL 2952 7) Type of application: DECEASED TRANSFER 8) Operating Licence Number: LGKZN01038					
5) Existing Licence Holder: MS MHLAMBI 1D NO. 5302195487082 6) Existing Licence Holder Address: P O BOX 50266 OSIZWENI KWAZULU NATAL 2952 7) Type of application: DECEASED TRANSFER 8) Operating Licence Number: LGKZN01030					
5) Existing Licence Holder: MS MHLAMBI ID NO. 5302195487082 6) Existing Licence Holder Address: P O BOX 50266 OSIZWENI KWAZULU NATAL 2952 7) Type of application: DECEASED TRANSFER 8) Operating Licence Number: LGKZN01036					
ID NO. 5302195487082 P O BOX 50266 OSIZWENI KWAZULU NATAL 2952 7) Type of application: DECEASED TRANSFER 8) Operating Licence Number: LGKZN01036					
KWAZULU NATAL 2952 7) Type of application: DECEASED TRANSFER 8) Operating Licence Number: LGKZN01030					
7) Type of application: DECEASED TRANSFER 8) Operating Licence Number: LGKZN01030					
7) Type of application: DECEASED TRANSFER 8) Operating Licence Number: LGKZN01030					
, , , , , , , , , , , , , , , , , , ,					
g) Vehicle Type: MINIBUS 10) 1 X 15 (SEATED) + 0 (STANDING)	000383				
11) Region: AMAJUBA					
2100F521005B10047394 - NEWCASTLE TO NONGOMA					
FROM NEWCASTLE TAXI RANK, LEFT KIRKLAND, RIGHT ALLEN STREET, LEFT N1, RIGHT MR483, RIGHT R34 LEFT R33 ONTO R69 RIGHT INTO R618 TO					
NONGOMA TAXI RANK AND RETURN.	IIGITI INTO NOTO TO				
12.2 2100F52100NE10047395 - NEWCASTLE TO EMPANGENI					
FROM NEWCASTLE TAXI RANK TURN LEFT INTO KIRKLAND STREET, TURN RIGHT INTO ALLEN STREET, TURN LEFT INTO M1, TURN RIGHT INTO M483					
TURN RIGHT INTO R34, INTO THE TAXI RANK IN EMPANGENI AND RETURN.					
12.3 2100F52100GN10047396 - NEWCASTLE TO NQUTHU					
FROM NEWCASTLE TAXI RANK LEFT KIRKLAND RIGHT ALLEN STREET LEFT N11 RIGHT MR483 RIGHT R34 ONTO NKANDE ROAD TO	NQUTHU TAXI RANK				
	AND RETURN.				
12.4 2100F521004R10047398 - NEWCASTLE TO VRYHEID	2100F521004R10047398 - NEWCASTLE TO VRYHEID				
FROM NEWCASTLE TAXI RANK, LEFT INTO KIRKLAND RIGHT ALLEN STREET LEFT MR483 RIGHT R34 LEFT R33 LEFT TO R33 VRYHE	EID TAXI RANK AND				
RETURN. 12.5 2100F52100H310047399 - NEWCASTLE TO DURBAN					
12.5 2100F32100H3399 - NEWCASTLE TO DURDAN					
FROM NEWCASTLE TAXI RANK, LEFT KIRKLAND, RIGHT ALLEN STREET, RIGHT N11, LEFT N3, LEFT INTO ALICE STREET LEFT INTO A RIGHT TO UMGENI ROAD DURBAN TAXI RANK AND RETURN.	FROM NEWCASTLE TAXI RANK, LEFT KIRKLAND, RIGHT ALLEN STREET, RIGHT N11, LEFT N3, LEFT INTO ALICE STREET LEFT INTO ALBERT STREET				
2202BQ2207BP10189241 - NEWCASTLE TO DUNDEE					
FROM NEWCASTLE TAXI RANK, LEFT KIRKLAND, RIGHT ALLEN STREET, RIGHT N11, LEFT R621 LEFT R68 TO DUNDEE TAXI RANK AND RETURN 2100F521003Q10047401 - NEWCASTLE TO DUNDEE					
FROM NEWCASTLE TAXI RANK, LEFT KIRKLAND RIGHT ALLEN STREET RIGHT M1 LEFT R621 LEFT R68 TO DUNDEE TAXI RANK AND RETURN.					
2100F521003Q10047402 - UTRECHT TO NEWCASTLE					
FROM UTRECHT TAXI RANK INTO R34, INTO MR483, INTO N11, INTO ALLEN STREET, RIGHT INTO VOORTREKKER STREET TO TERMINAS STREET TAXI RANK IN NEWCASTLE.					
2100F52100F500047404 - NEWCASTLE TO NEWCASTLE (TERMINUS STREET TAXI RANK)					
FROM NEWCASTLE TAXI RANK, RIGHT INTO SUTHERLAND STREET, RIGHT INTO KIRKLAND STREET, ONTO HATHORN STREET, LEFT PANORAMA DRIVE LEFT BOUNDRY ROAD (LENNOXTON), RIGHT INTO LINK STREET, INTO HOSPITAL STREET, LEFT INTO SUTHERLAND STREET, RIGHT INTO TERMINUS					
STREET TAXI RANK NEWCASTLE AND RETURN.					
12.10 2100F521004P10047400 - NEWCASTLE TO PIETERMARITZBURG					
FROM NEWCASTLE TAXI RANK, LEFT KIRKLAND, RIGHT ALLEN STREET, RIGHT N.1, LEFT INTO N3 RIGHT INTO CHURCH STREET TO)				
PIETERMARITZBURG TAXI RANK AND RETURN.					
	KZPRERC2794629 - NEWCASTLE TAXI RANK TO VEREENIGING TAXI RANK (ROUTE NO44) FROM NEWCASTLE TAXI RANK IN TERMINUS STREET PROCEED STRAIGHT INTO VOORTREKKER STREET TURN LEFT INTO KIRKLAND TURN RIGHT				
INTO ALLEN STREET TURN LEFT INTO R34 TURN LEFT INTO GENERAL HERTZOG ROAD TURN LEFT INTO UNION STREET TURN LEFT INTO					
VEREENIGING (ORANGE VAAL) TAXI RANK AND RETURN. KZPRERC2794678 - NEWCASTLE TAXI RANK TO ERMELO TAXI RANK (ROUTE NO45)					
FROM NEWCASTLE TAXI RANK IN TERMINUS STREET PROCEED STRAIGHT INTO VOORTREKKER STREET TURN LEFT INTO KIRKLAND TURN RIGHT					
INTO ALLEN STREET TURN LEFT ONTO M11 ROAD TO JOIN VOLKRUST ENTER TO VOLKRUST WITH LAINGSNEK STREET AMERSFOO N11 ROAD TO ERMELO WITH KIRKLAND STREET TURN RIGHT INTO JOUBERT STREET TURN LEFT INTO ENNIS STREET TURN RIGH					
STREET INTO APPROVED TAXI RANK IN ERMELO AND RETURN.					
12.13 KZPRERC2794727 - NEWCASTLE TAXI RANK TO PIET RETIEF TAXI RANK (ROUTE NO46)					
FROM NEWCASTLE TAXI RANK IN TERMINUS STREET PROCEED STRAIGHT INTO VOORTREKKER STREET TURN LEFT INTO KIRKLA INTO ALLEN STREET TURN LEFT TO N11 PASS CHARLESTOWN INTO LANGSNEK STREET AT VOLKRUST, TURN RIGHT INTO IS43 PA	ASS VUKUZAKHE				
TOWNSHIP INTO VAN RIEBIEK STREET AT WAKKERSTROOM TURN LEFT TO KRUGER STREET INTO 1843 PASS DURKES DROP (MAF STREET AT PIET RETIEF TURN RIGHT TO ZUIDEND STREET TURN LEFT INTO WEST END STREET INTO POET RETIEF TAXI RANK AN					
KZPRERC2794776 - NEWCASTLE TAXI RANK TO SECUNDA (ROUTE NO 49)					
FROM NEWCASTLE TAXI RANK IN TERMINUS STREET LEFT KIRKLAND STREET TURN LEFT ALLEN STREET LEFT JOINING NI 1 PROCEED STRAIGHT					
PASS STANDERTON PROCEED STRAIGHT TURN LEFT R23 RIGHT INTO R546 TURN RIGHT TO A LUTHULI STREET SOEKODIBENG ST TAXI RANK AND RETURN.	INCEL TO SECUNDA				
12.15 KZPRERC2794825 - NEWCASTLE TAXI RANK TO LADYSMITH TAXI RANK (ROUTE NO56)					
FROM NEWCASTLE TAXI RANK IN TERMINUS STREET PROCEED STRAIGHT INTO VOORTREKKER STREET TURN LEFT INTO KIRKLAND TURN RIGHT INTO ALLEN STREET TURN RIGHT INTO MI1 TURN RIGHT ONTO CROWSHOW STREET TURN LEFT INTO ALEXANDRA STREET TURN RIGHT INTO					
FORBES STREET TURN RIGHT INTO MIT TURN RIGHT ONTO CROWSHOW STREET TURN LEFT INTO ALEXANDRA STREET TURN RIGHT INTO FORBES STREET TURN RIGHT INTO QUEEN STREET INTO APPROVED TAXI RANK IN LADYSMITH AND RETURN.					
FORBES STREET TURN RIGHT INTO QUEEN STREET INTO APPROVED TAXI RANK IN LADYSMITH AND RETURN. 12.16 KZPRERC2794874 - NEWCASTLE TAXI RANK TO FRANKFORT TAXI RANK (ROUTE NO58)	AND TUDN STOLET				
FORBES STREET TURN RIGHT INTO QUEEN STREET INTO APPROVED TAXI RANK IN LADYSMITH AND RETURN.					



GAZETTE LGKZNG09-2022-JUN

REGION: ALL

12.17	KZPRERC2794923 - NEWCASTLE TAXI RANK TO ULUNDI TAXI RANK (ROUTE NO59) FROM NEWCASTLE TAXI RANK IN TERMINUS STREET PROCEED STRAIGHT INTO VOORTREKKER STREET TURN LEFT INTO KIRKLAND STREET TURN RIGHT INTO ALLEN STREET LEFT INTO N11 TURN RIGHT TO JOIN P483 TURN RIGHT INTO R34 TURN LEFT AT BLOOD RIVER INTO R34 TOWARDS STILLWATER CONTINUE TOWARDS VRYHEID AND TURN RIGHT TO JOIN MEL MOTH ROAD LEFT INTO ULUNDI TURN OFF PROCEED UNTIL ULUNDI TAXI RANK AND RETURN.
12.18	KZPRERC2794972 - UTRECHT TAXI RANK TO PARK CITY (JHB) TAXI RANK (ROUTE NO57) FROM UTRECHT TAXI RANK TO HOOG STREET RIGHT VAN ROYEN STREET LEFT VOOR STREET RIGHT R4 MEMEL ROAD PROCEED AND JOIN N3 TURN LEFT TO JOHANNESBURG INTO M2 WEST OFF RAMP LEFT HARROW ROAD LEFT MOSLEY STREET 6 RIGHT END STREET LEFT JOBBE STREET INTO VAN WELLEIGH LEFT PLEIN STREET RIGHT RISSIK STREET RIGHT BEVIER STREET LEFT WANDERER LEFT TO PARK CITY TAXI RANK AND RETURN.
12.19	KZPRERC2795070 - UTRECHT TAXI RANK TO BARAGWANETH TAXI RANK (ROUTE NO60) FROM UTRECHT TAXI RANK HOOK STREET TURN RIGHT TO VAN ROYEN STREET TURN LEFT VOOR STREET TURN RIGHT TO N11 INTO VOLKSRUST TURN LEFT ADELAIDE TAMBO TURN RIGHT RSI LEFT ONTO N3 LEFT INTO M2 WEST TURN LEFT INTO M1 SOUTH ONTO VAN DER BYL PARK/ SOWETO (131) FOLLOW 115A SOWETO ROUTE BARAGWANETH TAXI RANK AND RETURN.
12.20	KZPRERC2795119 - UTRECHT TAXI RANK TO VEREENIGING TAXI RANK (ROUTE NO66) FROM UTRECHT TAXI RANK HOOK STREET TURN RIGHT TO VAN ROYEN STREET TURN LEFT VOOR STREET TURN RIGHT TO N11 TURN RIGHT R34 RIGHT R103 TURN R51 TURN RIGHT INTO N3 TURN LEFT R54 TO VEREENIGING INTO GENERAL HERTZOG STREET TURN LEFT TO UNION STREET TURN LEFT TO VEREENIGING (ORANGE VAAL TAXI RANK) AND RETURN.
12.21	KZPRERC2795168 - UTRECHT TAXI RANK TO WITBANK TAXI RANK (ROUTE NO67) FROM UTRECHT TAXI RANK HOOK STREET TURN RIGHT TO VAN ROYEN STREET TURN LEFT VOOR STREET TURN RIGHT TO RI1 AMERSFOORT SCHOENING STREET TURN LEFT TO SYBRAND VAN NIEKER STREET R39 TO MARGEZON R39 TURN RIGHT TO R17 TURN LEFT TO R39 TO BETHEL R545 CHURCH STREET TURN RIGHT WITH CLER STREET TURN R545 TURN LEFT TO PROVINCIAL ROAD TURN RIGHT TO VOORTREKKER STREET TURN LEFT TO EADIE STREET TO WITBANK TAXI RANK AND RETURN.
12.22	KZPRERC2795021 - UTRECHT TAXI RANK TO FRANKFORT TAXI RANK (ROUTE NO68) UTRECHT TAXI RANK HOOG STREET TURN RIGHT TO VAN ROOYEN STREET TURN LEFT VOOR STREET TURN RIGHT 184 TURN LEFT N11 RIGHT R34 TURN RIGHT TO R103 TURN LEFT INTO R34 WITH BACK STREET IN FRANKFORT TURN RIGHT INTO NAMAHADI STREET INTO APPROVED TAXI RANK IN FRANKFORT AND RETURN.



1)	Application Number: APP0140757	2)	Gazette Number: LGKZNG09-2022-JUN		
	Applicant: LN MHLAMBI	4)	Applicant Address:		
	ID NO. 6601011361085 Association: OSIZWENI UTRECHT B.TAXI ASSOCIATION		P.O BOX 50266 OSIZWENI		
			2952		
5)	Existing Licence Holder: MS MHLAMBI ID NO. 5302195487082	6)	Existing Licence Holder Address: P O BOX 50266		
	ID NO. 5502 195467062		OSIZWENI		
			KWAZULU NATAL		
			2952		
7)	Type of application: DECEASED TRANSFER AND NEW OPERATING	8)	Operating Licence Number: LGKZN0103000272		
	LICENCE		A V 45 (OF ATER) + O (OT ANDINO)		
-,	Vehicle Type: MINIBUS	10)	1 X 15 (SEATED) + 0 (STANDING)		
	Region: AMAJUBA				
12.1	2100F62100F500047392 - OSIZWENI POST OFFICE TO NEWCASTLE (TERMINUS STREET TAXI RANK)				
	FROM OSIZWENI POST OFFICE OSIZ3 STREET, TURN RIGHT INTO OSIZ2 STREET, TURN RIGHT INTO OB2 STREET, TURN LEFT OSIZ1 STREET, TURN LEFT INTO MR483, TURN LEFT INTO N11 ROAD, RIGHT INTO ALLEN STREET, LEFT INTO KIRKLAND STREET, TURN RIGHT INTO VOORTREKKER STREET				
	TO TERMINUS STREET TAXI RANK NEWCASTLE AND RETURN				
12.2	2100F521005B10047394 - NEWCASTLE TO NONGOMA				
	FROM NEWCASTLE TAXI RANK, LEFT KIRKLAND, RIGHT ALLEN STREET, LEFT N1, RIGHT MR483, RIGHT R34 LEFT R33 ONTO R69 RIGHT INTO R618 TO				
12.3	NONGOMA TAXI RANK AND RETURN.				
12.3	2100F52100NE10047395 - NEWCASTLE TO EMPANGENI				
	FROM NEWCASTLE TAXI RANK TURN LEFT INTO KIRKLAND STREET, TURN RIGHT INTO ALLEN STREET, TURN LEFT INTO M1, TURN RIGHT INTO MR483, TURN RIGHT INTO R34. INTO THE TAXI RANK IN EMPANGENI AND RETURN.				
12.4	2100F52100GN10047396 - NEWCASTLE TO NQUTHU				
	FROM NEWCASTLE TAXI RANK LEFT KIRKLAND RIGHT ALLEN STREET LEFT	N11 RIG	HT MR483 RIGHT R34 ONTO NKANDE ROAD TO NQUTHU TAXI RANK		
	AND RETURN.				
12.5	2100F52100M110047397 - NEWCASTLE TO DUMBE				
	FROM NEWCASTLE TAXI RANK, LEFT KIRKLAND RIGHT ALLEN LEFT N11 LEFT MR483 RIGHT R34 LEFT R33 RIGHT DUMBE TAXI RANK IN PAULPIETERSBURG AND RETURN.				
12.6	2100F521004R10047398 - NEWCASTLE TO VRYHEID				
	FROM NEWCASTLE TAXI RANK, LEFT INTO KIRKLAND RIGHT ALLEN STREET LEFT MR483 RIGHT R34 LEFT R33 LEFT TO R33 VRYHEID TAXI RANK AND RETURN.				
12.7	2100F52100H310047399 - NEWCASTLE TO DURBAN				
	FROM NEWCASTLE TAXI RANK, LEFT KIRKLAND, RIGHT ALLEN STREET, RIGHT N11, LEFT N3, LEFT INTO ALICE STREET LEFT INTO ALBERT STREET				
	RIGHT TO UMGENI ROAD DURBAN TAXI RANK AND RETURN.				
12.8	2202BQ2207BP10189241 - NEWCASTLE TO DUNDEE				
	FROM NEWCASTLE TAXI RANK, LEFT KIRKLAND, RIGHT ALLEN STREET, RIGHT N11, LEFT R621 LEFT R68 TO DUNDEE TAXI RANK AND RETURN				
12.9	2100F521003Q10047401 - NEWCASTLE TO DUNDEE				
	FROM NEWCASTLE TAXI RANK, LEFT KIRKLAND RIGHT ALLEN STREET RIGHT M1 LEFT R621 LEFT R68 TO DUNDEE TAXI RANK AND RETURN.				
12.10	2100F521003Q10047402 - UTRECHT TO NEWCASTLE				
	FROM UTRECHT TAXI RANK INTO R34, INTO MR483, INTO N11, INTO ALLEN STREET, RIGHT INTO VOORTREKKER STREET TO TERMINAS STREET TAXI				
12.11	RANK IN NEWCASTLE. 2202BS2100F600047418 - OSIZWENI TOP RANK P209 TO KWA-MDAKANE TAXI RANK				
12.12	FROM OSIZWENI TOP RANK P209 ROAD TO KWA-MDAKANE TAXI RANK AND RETURN. 2202BQ2206LS10189243 - NEWCASTLE TO DURBAN				
	FROM NEWCASTLE TAXI RANK TURN LEFT INTO KIRKLAND THEN TURNS RIGHT INTO ALLEN STREET THEN TURNS RIGHT INTO N1 THEN TURNS LEFT INTO N3 THEN TURNS LEFT INTO ALICE STREET THEN TURNS LEFT INTO ALBERT STREET THEN TURNS RIGHT INTO UMGENI ROAD DURBAN TAXI RANK AND RETURN.				
12.13	2202BQ2207J810189248 - NEWCASTLE TO PAULPIETERSBURG				
	FROM NEWCASTLE TAXI RANK TURN LEFT INTO KIRKLAND THEN TURNS RI MR483 THEN TURN RIGHT INTO R34 THEN TURN LEFT INTO R33 THEN TURN				
12.14	2202BQ2202BQ00189240 - UTRECHT TO NEWCASTLE				
	FROM UTRECHT TAXI RANK INTO R34 THEN INTO MR483 THEN INTO N11 THE TO TERMINAS STREET TAXI RANK IN NEWCASTLE.	EN INTO	ALLEN STREET THEN RIGHT INTO VOORTREKKER STREET THEN		
12.15	2202BQ2207GY10189245 - NEWCASTLE TO NQUTHU				
	FROM NEWCASTI E TAXI RANK TURN I EET INTO KIRKI AND THEN TURNS DIE	GHT INT	O ALLEN STREET THEN TURNS LEET INTO MITTHEN TURNS PIGHT		
	FROM NEWCASTLE TAXI RANK TURN LEFT INTO KIRKLAND THEN TURNS RIGHT INTO ALLEN STREET THEN TURNS LEFT INTO N1 THEN TURNS RIGHT INTO MR483 THEN TURNS RIGHT INTO R34 ONTO NKANDE ROAD TO NQUTHU TAXI RANK AND RETURN.				
12.16	2202BQ2207XJ10189246 - NEWCASTLE TO EMPANGENI				
	FROM NEWCASTLE TAXI RANK, TURN LEFT INTO KIRKLAND STREET THEN TURN RIGHT INTO ALLEN STREET THEN TURN LEFT INTO N1 THEN TURN				
	RIGHT INTO MR483 THEN TURN RIGHT INTO R34 THEN TO THE TAXI RANK IN EMPANGENI AND RETURN.				



LGKZNG09-2022-JUN REGION: ALL

| 12.17 | 2100F521004P10047400 - NEWCASTLE TO PIETERMARITZBURG

FROM NEWCASTLE TAXI RANK, LEFT KIRKLAND, RIGHT ALLEN STREET, RIGHT №1, LEFT INTO N3 RIGHT INTO CHURCH STREET TO PIETERMARITZBURG TAXI RANK AND RETURN.

11)



GAZETTE

LGKZNG09-2022-JUN

REGION: ALL

Application Number: APP0140770

Applicant: EK NGCOBO ID NO. 7109205509088

Association: ZAMUKULUNGISA-NDWEDWE TAXI OWNERS ASS.

Existing Licence Holder: NOT APPLICABLE ID NO. NOT APPLICABLE 5)

Type of application: NEW OPERATING LICENCE 7)

Vehicle Type: MINIBUS 91 Region: GREATER NORTH

Gazette Number: LGKZNG09-2022-JUN 2)

Applicant Address: 4) COTTONLANDS VERULM

4340

Existing Licence Holder Address: 6) NOT APPLICABLE

Operating Licence Number: NOTAVAILABLE 8)

1 X 15 (SEATED) + 0 (STANDING) 10)

12.1 2206U222027Q10047630 - VERULAM TO STANGER

22060222027G10047630 - VEROLAM TO STANGER
5.1. FROM IRELAND STREET TAXI RANK PROCEED TO ROBOTS AT MOSS STREET, TURN RIGHT INTO MOSS STREET AT FOUR WAY STOP, TURN RIGHT
SHALIMAR ROAD, JOINING CEMETARY ROAD, TURN RIGHT INTO P100, TURN LEFT R102, TURN LEFT INTO CHIEF ALBERT LUTHULI STREET, TURN
RIGHT INTO BALCOM STREET AND RANK AT MARKET PLAZA AND RETURN VIA THE SAME AS ABOVE
5.2.FROM IRELAND STREET TAXI RANK PROCEED TOWARDS BP GARAGE, TURN RIGHT INTO INANDA ROAD, TURN RIGHT R102, FROM R102 SAME AS
5.1.5.3.FROM IRELAND STREET TAXI RANK PROCEED STRAIGHT TOWARDS BP GARAGE, JOINING OLD MIAN ROAD (M27), TURN LEFT N2, TURN LEFT
R74, TURN LEFT INTO KING GEORGE ROAD, TURN LEFT K/MARKET PLAZA RANK AND RETURN ON THE SAME ROUTE

12.2

2206U22202H100047629 - VERULAM TO TONGAAT
FROM IRELAND STREET TAXI RANK PROCEED TO ROBOT AT MOSSS STREET, TURN RIGHT INTO MOSS STREET AT FOUR WAY STOP, TURN RIGHT INTO
SHALIMAR BECOMING CEMETARY ROAD, TURN RIGHT INTO P100, TURN LEFT INTO R102, PROCEED TO TONGAAT, TURN LEFT TO MARKET LANE TO
TONGAAT TAXI RANK AND RETURN VIA THE SAME ROUTE.
FROM IRELAND TAXI RANK PROCEED STRAIGHT UP TO BP GARAGE, TURN RIGHT INTO INANDA ROAD, AT THE ROBOT, TURN RIGHT INTO R02 AND
PROCEED TO TONGAAT, LEFT INTO MARKET LANE TO TONGAAT TAXI RANK AND RETURN VIA THE SAME ROUTE.

12.3 2206U22206LS00047628 - NDWEDWE TO DURBAN

> FROM NDWEDWE MISSION ON D1514, TURN RIGHT INTO P100, PROCEED STRAIGHT, PASS NDWEDWE TAXI RANK, NDWEDWE COURT, COTTONLANDS, CANELANDS, TURN RIGHT INTO CEMETARY ROAD BECOMING SHALIMAR ROAD, TURN LEFT, PASS MOSS STREET, TURN LEFT INTO IRELAND STREET, TURN RIGHT INTO INANDA ROAD, TURN LEFT R02, JOINING M41 EITHER TURN ACOUND AT THE RANK AND PROCEED STRAIGHT ON IRELAND STREET, TURN RIGHT INTO INANDA ROAD, TURN LEFT R02, JOINING M41 EITHER TURN LEFT INTO N2 SOUTHBOUND, LEFT NORTH COAST ROAD BECOMING UMGENI ROAD, TURN RIGHT LEOPOLD STREET, TURN LEFT GREY STREET, TURN RIGHT PRINCE EDWARD STREET AND RANK ALTERNATIVE

> FROM M41, TURN LEFT M4, JOINING STANGER STREET, TURN RIGHT INTO ORDINANCE ROAD, TURN LEFT INTO GREY STREET, TURN RIGHT INTO PRINCE EDWARD STREET AND RANK3.2.FROM NDWEDWE MISSION ON D1514, TURN LEFT P100, PROCEED STRAIGHT TO NDWEDWE TAXI RANK, NDWEDWE COURT, COTTONLANDS, CANELANDS, TURN RIGHT INTO CEMETARY ROAD BECOMING SHALIMAR ROAD, TURN LEFT INTO MOSS STREET, TURN LEFT INTO IRELAND STREET, TURN AROUND AT THE RANK AND PROCEED STRAIGHT ON IRELAND STREET, JOINING OLD MAIN ROAD (M7), RIGHT M4 AND FROM M4 SAME AS 3.1.

2206U22206RK00047646 - VERULAM TO PINETOWN 12.4

FROM IRELAND STREET TAXI RANK PROCEED STRAIGHT UP TO BP GARAGE, TURN RIGHT INTO INANDA ROAD, TURN LEFT RIO2, JOINING M41, TURN LEFT N2 SOUTHBOUND, LEFT INTO INANDA ROAD / UMGENI ROAD, OFF-RAMP, STRAIGHT INTO UMGENI SERVICE ROAD, TURN RIGHT INTO UMGENI ROAD (M19), TURN RIGHT INTO OLD MAIN ROAD, TURN LEFT INTO ANDERSON ROAD AND RANK, RETURN BACK TO VERULAM TAXI RANK ON THE SAME ROUTE.

12.5 2206U22206U200047626 - VERULAM TO CANELANDS

FROM IRELAND STREET TAXI RANK, PROCEED TO ROBOT AT MOSS STREET, TURN RIGHT INTO MOSS STREET, AT THE FOPURWAY STOP, TURN RIGHT INTO SHALIMAR ROAD, TURN LEFT INTO CEMETARY ROAD, LEFT P100, LEFT NEW GLASGLOW ROAD BECOMING LARSON ROAD, LEFT INTO DUIKER ROAD, LEFT INTO NYALA ROAD, RIGHT INTO LARSON ROAD, BECOMING NEW GLASGLOW ROAD, LEFT P100, LEFT INTO STATION PARK ROAD, TURN AROUND, AND BACK TO P100 AND RETURN TO VERULAM TAXI RANK ON THE SAME ROUTE.

OR FROM IRELAND STREET TAXI RANK PROCEED TO BP GARAGE, TURN RIGHT INTO INANDA ROAD, AT ROBOT TURN RIGHT INTO R02, TURN LEFT INTO P100, TURN LEFT INTO DUIKER ROAD, TURN LEFT INTO NYALA ROAD, TURN RIGHT INTO LARSON ROAD BECOMING NEW GLASGLOW ROAD, TURN LEFT INTO DUIKER ROAD, TURN LEFT INTO LARSON ROAD BECOMING NEW GLASGLOW ROAD, TURN LEFT P100, TURN LEFT INTO PARK STATION ROAD, TURN AROUND ON STATION PARK ROAD BACK TO P100 AND RETURN TO VERULAM TAXI RANK ON THE SAME ROUTE.

12.6 2206U22206U200047627 - VERULAM - NDWEDWE MISSION

> FROM IRELAND STREET TAXI RANK PROCEED TO ROBOT. TURN RIGHT INTO MOSS STREET, AT THE FOURWAY STOP TURN RIGHT INTO SHALIMAR ROAD, TURN LEFT AT CEMETARY ROAD, TURN LEFT AT 1900, PASS CANELANDS, COTTONLANDS, NDWEDWE COURT, NDWEDWE TAXI RANK, TURN LEFT D1514, TURN AROUND AT D1570 AND RETURN TO VERLAM ON THE SAME ROUTE.

FROM IRELAND STREET TAXI RANK PROCEED TOWARDS BP GARAGE, TURN RIGHT INTO INANDA ROAD, TURN RIGHT INTO R02, TURN LEFT AT P100, PASS CANELANDS, COTTONLANDS, NDWEDWE COURT, NDWEDWE TAXI RANK, TURN LEFT D1514, TURN AROUND AT D1570, AND RETURN TO VERULAM TAXI RANK ON THE SAME ROUTE

12.7

2206U22206U200047633 - VERULAM TO MORELAND FROM IRELAND STREET TAXI RANK PROCEED TO ROBOT AT MOSS STREET, TURN RIGHT INTO MOSS STREET, AT FOUR WAY STOP, TURN RIGHT INTO SHALIMAR ROAD JOINING CEMETARY ROAD, TURN RIGHT PIOD, STRAIGHT TO JOIN WICK STREET (P99), PASSING BARRS FLAT, UMDLOTI SCHOOL, TURN AROUND AT D575 AND RETURN TO VERULAM TAXI RANK ON THE SAME ROUTE. FROM IRELAND STREET TAXI RANK PROCEED STRAIGHT TO BY GARAGE, TURN RIGHT INTO INANDA ROAD, TURN RIGHT INTO MIOZ, TURN RIGHT INTO WICK STREET (P99), PASSING BARRS FLAT, UMDLOTI SCHOOL, TURN AROUND AT D575 AND RETURN TO VERULAM TAXI RANK ON THE SAME ROUTE.

12.8

2206U22206U20047635 - VERULAM TO COTTONLANDS
FROM IRELAND STREET TAXI RANK PROCEED TO THE ROBOT AT MOSS STREET, TURN RIGHT INTO MOSS STREET, AT FOUR WAY STOP TURN RIGHT INTO SHALIMAR ROAD, TURN LEFT INTO CEMETARY ROAD, TURN LEFT 1910, TURN LEFT L368 AND RETURN TO VERULAM TAXI RANK ON THE SAME ROUTEFROM IRELAND STREET TAXI RANK PROCEED STRAIGHT TO BP GARRAGE, TURN RIGHT INTO INANDA ROAD, TURN RIGHT R02, TURN LEFT P100, TURN LEFT L368 AND RETURN TO VERULAM TAXI RANK ON THE SAME ROUTE.

2206U22206U200047638 - VERULAM - RIVERVIEW
FROM IRELAND STREET TAXI RANK PROCEED TO ROBOT AT MOSS STREET, TURN RIGHT INTO MOSS STREET, TURN RIGHT INTO RUSSOM STREET,
JOINING MISSION ROAD, PASS UMHLOTI HEIGHTS, MISSION ROAD BECOMING ESTUARY DRIVE, TURN LEFT INTO RUSSOM STREET, TURN LEFT INTO
MOSS STREET, TURN LEFT INTO IRELAND STREET AND RANK AT THE VERULAM TAXI RANK.



LGKZNG09-2022-JUN

REGION: ALL

2206U22206U200047639 - VERULAM TO NDWEDWE / INTAPHUKA / SMAMANE
FROM IRELAND STREET TAXI RANK PROCEED TO ROBOT AT MOSS STREET, TURN RIGHT INTO MOSS STREET, AT FOUR WAY STOP TURN RIGHT INTO
SHALIMAR ROAD, TURN LEFT INTO CEMETARY ROAD, TURN LEFT P100, TURN LEFT EITHER AT D1601, D1574 (ANOTHER LEFT AT D1600) AND D1600 TO
JOIN D1515, TURN RIGHT INTO P713, TURN LEFT P100, TURN AROUND AT THE NDWEDWE TAXI RANK ON P100, PROCEED ON P100 AND TURN RIGHT
INTO CEMETARY ROAD, JOINING SHALIMAR ROAD, TURN LEFT INTO MOSS STREET, TURN LEFT INTO IRELAND STREET AND RANK AT THE VERULAM
TAXI RANK.
FROM DELI AND STREET TAXI RANK OR DOCESSOR OF DESCRIPTION.

FROM IRELAND STREET TAXI RANK PROCEED STRAIGHT UP TO BP GARAGE, TURN RIGHT INTO INANDA ROAD, TURN RIGHT RIO2, TURN LEFT P100, TURN LEFT EITHER AT D1601, D1574, ANOTHER LEFT AT D1600 AND D1600 TO JOIN D1515, TURN RIGHT P713, TURN AROUND AT THE NDWEDWE TAXI RANK ON P100, PROCEED ON P100 AND TURN RIGHT R102, TURN LEFT INTO INANDA ROAD, TURN LEFT INTO IRELAND STREET TAXI RANK AND RANK AT THE VERULAM TAXI RANK

12.11 2206U22206U200047642 - VERULAM TO UMFOLOSI

22/06/22/06/22/042-1VERULAM 10 UMFOLOSIS
FROM IRELAND STREET TAXI RANK, PROCEED TO ROBOT AT MOSS STREET, TURN RIGHT INTO MOSS STREET, AT FOURWAY STOP, TURN LEFT INTO RUSSOM STREET, TURN RIGHT INTO TODD STREET, BECOMING #8, TURN RIGHT P521, TURN LEFT INTO UMFOLOSI SETTLEMENT, ACCESS ROAD NEAR UMDLOTI RIVER BRIDGE, TURN AROUND AT THE SETTLEMENT AND RETURN TO VERLAM TAXI RANK ON THE SAME ROUTE. FROM IRELAND STREET TAXI RANK, PROCEED STRAIGHT, TURN RIGHT INTO TODD STREET, BECOMING #8, TURN RIGHT P521, TURN LEFT INTO UMFOLOSI SETTLEMENT, ACCESS (NEAR MDLOTI RIVER BRIDGE), TURN AROUND AT THE SETTLEMENT AND RETURN TO VERULAM TAXI RANK ON THE SAME ROUTE.

12.12 2206U22206U200047643 - VERULAM TO EMONA

FROM IRELAND STREET TAXI RANK, PROCEED TO ROBOT AT MOSS STREET, TURN RIGHT INTO MOSS STREET, AT FOURWAY STOP, TURN RIGHT AT SHALIMAR ROAD, TURN LEFT AT CEMETARY ROAD, TURN LEFT AT #00, TURN RIGHT D1653, TURN LEFT D865, TURN AROUND AT D864 AND RETURN TO VERULAM TAXI RANK ON THE SAME ROUTE. FROM IRELAND STREET TAXI RANK, PROCEED STRAIGHT UP TO BP GARAGE, TURN RIGHT INTO INANDA ROAD, TURN RIGHT R102, TURN LEFT AT P100, TURN RIGHT D1653, TURN LEFT D865, TURN AROUND AT D864 AND RETURN TO VERULAM TAXI RANK ON THE SAME ROUTE.

2206U22206U800047640 - NDWEDWE TO UMHLANGA ROCKS FROM NDWEDWE TAXI RANK PROCEED STRAIGHT ON P100, PASSING MAVELA, COTTONLANDS, CANELANDS, TURN RIGHT CEMETARY ROAD, JOINING SHALIMAR ROAD, TURN LEFT INTO MOSS STREET, TURN RIGHT INTO IRELAND STREET, JOINING OLD MAIN ROAD (MZ7), TURN RIGHT N2, TURN LEFT M41, TURN LEFT AT UMHLANGA ROCKS DRIVE, TURN LEFT AT RIDGE ROAD, INTO UMHLANGA ROCKS TAXI RANK AND RETURN VIA THE SAME ROUTE. FROM NDWEDWE TAXI RANK PROCEED STRAIGHT ON P100, PASSING MAVELA, COTTONLANDS, CANELANDS, TURN RIGHT R102, JOINING M41, TURN LEFT AT UMHLANGA ROCKS DRIVE, TURN LEFT AT RIDGE ROAD INTO UMHLANGA ROCKS TAXI RANK AND RETURN VIA THE SAME ROUTE.

2206U2239QWS00047632 - VERULAM TO HAZELMERE FROM IRELAND STREET TAXI RANK PROCEED TO ROBOT AT MOSS STREET, TURN RIGHT INTO MOSS STREET, AT FOURWAY STOP, TURN RIGHT INTO SHALIMAR ROAD, TURN LEFT INTO CEMETARY ROAD, TURN LEFT INTO PIO0, TURN LEFT INTO NEW GLASGOW ROAD BECOMING LARSON ROAD (P530), JOINING P239, TURN AROUND AT THE DAM'S GATE AND RETURN TO VERULAM TAXI RANK ON THE SAME ROUTE.OR FROM IRELAND STREET TAXI RANK PROCEED TO BP GARAGE, TURN RIGHT INTO INANDA ROAD, AT THE ROBOT TURN RIGHT INTO RO2, TURN LEFT INTO P100, TURN LEFT INTO NEW GLASGOW ROAD BECOMING LARSON ROAD (P530), JOINING P239, TURN AROUND AT THE DAM'S GATE AND RETURN TO VERULAM TAXI RANK ON THE SAME ROUTE.



GAZETTE

LGKZNG09-2022-JUN

REGION: ALL

Application Number: APP0140779

Applicant: JL KHUMALO ID NO. 5906040900089

Association: KWAMNYANDU TAXI OWNERS ASSOCIATION

Existing Licence Holder: PM CEBISA 5)

ID NO. 5010145705087

Gazette Number: LGKZNG09-2022-JUN 2)

Applicant Address: 4) BB1216 NANDI ROAD **UMLAZI** 4066

Existing Licence Holder Address: 6)

P O BOX 1216 BB NANDI ROAD **UMLAZI** KWA-ZULU NATAL 4680

Type of application: DECEASED TRANSFER AND NEW OPERATING 7) LICENCE

9) Vehicle Type: MINIBUS

Region: NINGIZMU 2 11)

8) Operating Licence Number: LGKZN1203000704

1 X 15 (SEATED) + 0 (STANDING) 10)

12.1 2206QB21004R00049767 - UMLAZI SECTION Z TO DURBAN METRO

> FROM Z RANK JOIN ROAD 2403 TO PHASE 4.5.6.7.8, LEFT INTO ROAD 2456 INTO ROAD 2474 AND RETURN ALONG ROAD 2456, RIGHT INTO ROAD 2403, RIGHT INTO 107159, RIGHT INTO SOUTH SPINAL ROAD, TURN INTO (MR60), UMBUMBULU ROAD TO Y SECTION PHILANI AREA AND RETURN, TURN LEFINTO MR60, RIGHT INTO ROAD 2103 U SECTION, TURN LEFT INTO ROAD 2108, RIGHT INTO MAYIBUYE DRIVE, TURN LEFT INTO GUM TREE CRESCENT, JOIN MAYIBUYE DRIVE AND PROCEED AS PER ROUTE 5.

2206QB21004R00049768 - UMLAZI SECTION Z TO DURBAN METRO

FROM Z RANK JOIN MKHIWANE STREET, LEFT INTO MAYIBUYE DRIVE, TURN RIGHT INTO ROAD1603, TURN RIGHT INTO UMDLEBE ROAD, RIGHT INTO BANANA ROAD, LEFT JOIN UMDLEBE ROAD, RIGHT INTO ROAD 1603 INTO ROAD 1703, 1702, UNIT 17, TURN RIGHT, JOIN MANGOSUTHU HIGHWAY AND PROCEED AS PER ROUTE 5.

12.3

2206QB21004R00049765 - UMLAZI SECTION Z TO DURBAN METRO
FROM Z RANK, JOIN SPINAL ROAD, TURN RIGHT INTO SIMELNANE ROAD, TURN RIGHT INTO DINIZULU GROVE, TURN RIGHT INTO BHUBESI PLACE AA,
TURN RIGHT INTO NGWENYA GROVE, TURN RIGHT INTO BOYI SIMELANE AVENUE, LEFT INTO MUGABE ROAD, LEFT INTO SOUTH SPINAL ROAD AND PROCEED AS PER ROUTE 5

12.4 2206QB21004R00049766 - UMLAZI SECTION Z TO DURBAN METRO

> FROM Z RANK, JOIN SOUTH SPINAL ROAD, TURN RIGHT INTO CHICAGO CRESCENT AA AND RETURN RIGHT INTO SOUTH SPINAL ROAD TO CC SECTION, SOUTH SPINAL ROAD, TURN INTO BHAMBATHA STREET, TURN INTO SHAKA CIRCLE (BB). TURN RIGHT INTO BHAMBATHA STREET, TURN LEFT INTO JEQE LN, TURN RIGHT INTO MAFUKUZELA STREET, TURN LEFT INTO MSQHOBOZA CRESCENT, TURN LEFT INTO MNYANDU ROAD, TURN RIGHT INTO NANDI ROAD, LEFT INTO MAFUKUZELA STREET, RIGHT INTO JEQE LN, LEFT INTO SOUTH SPINAL ROAD AND PROCEED AND PROCEED AS PER ROUTE 5.

12.5 2206QB21004R00049769 - UMLAZI SECTION Z TO DURBAN METRO

> 5.1 FROM Z RANK JOIN SOUTH SPINAL ROAD LEFT INTO ROAD 2631 INTO KING SENZANGAKHONA CLOSE AND RETURN RIGHT INTO SOUTH SPINAL 3.1. FROM 2 RAINK, JOHN 3-JOHN 3-JOHN READ (LEFT INTO KOAD 2031 INTO KING 3-EIZANGARIONA CLOSE AND KETJORN KIGHT INTO SOLD THE SPINAR ROAD, TURN RIGHT INTO MAYIBUYE STREET, TURN LEFT INTO PHAMBILI ROAD, P SECTION, TURN RIGHT INTO MAYIBUYE DRIVE, TURN LEFT INTO ROAD 421 AND JOIN MANGOSUTHU HIGHWAY, V ROBOT, PASS EZIMBUZINI, PASS MSHIYENI HOSPITAL, PASS REUNION, JOIN \$40, JOIN \$40, FREEWAY TO DURBAN INTO WEST STREET TO POINT ROAD, TURN LEFT INTO FIELD STREET, TURN LEFT INTO PINE STREET, ALONG KINGSGATE TO MARKET, TO RANK101/50 AND RETURN ALONG THE SAME ROUTE IN REVERSE.

> 5.2. FROM Z RANK JOIN MKHIWANE STREET, LEFT INTOMAYIBUYE DRIVE, TURN RIGHT INTO ROAD1603, INTOEPHRAIM MDALA INTO MAPHUMULO ROAD, RIGHT INTOMANGOSUTHU HIGHWAY TO SOUTH COAST ROAD PASS WEMA, MOBENI, CLAIRWOOD, LEFT INTO EDWIN SWALES VCDRIVE RIGHT INTO SARNIA ROAD, INTO UMBILO ROAD, RIGHTINTO BEREA ROAD, LEFT INTO WARWICK AVENUE, RIGHT INTO ALICE STREET, RIGHT INTO MARKET ROAD AND PROCEED TO MARKET RANK 101/50, AND RETURN

> 5.3. FROM MANGOSUTHU HIGHWAY, RIGHT INTO ROAD NO.12 AND PROCEED TURNING LEFT INTO EZIMBUZINI TAXI RANK OR PROCEED JOINING OLD SOUTH COAST ROAD, RIGHT INTO SOUTH COAST ROAD, PROCEED TO JOIN M4 INKOSI ALBERTLUTHULI FREEWAY AND PROCEED TO RANK101/50.

5.4. FROM MANGOSUTHU HIGHWAY TURN LEFT INTO OFF RAMP "TO MSHIYENI HOSPITAL AND TURNING LEFT INTO AN ONRAMP TO MANGOSUTHU HIGHWAY INTO SOUTH COAST ROAD AND PROCEED TO THE M4 (INKOSI ALBERT LUTHULI FREEWAY). LEFT INTO MOORE ROAD OFF RAMP INTO WARWICK AVENUE, RIGHT INTO ALICE STREET, RIGHT INTO MARKET ROAD AND PROCEED TO RANKI01/50 ON MARKET ROAD.

5.5. FROM M4 RIGHT INTO WEST STREET INTO POINT ROAD, RIGHT "INTO BAY TERRACE, RIGHT INTO STANGER STREET, LEFT INTO ORDNANCE ROAD, INTO LEOPARD STREET, INTO WARWICK AVENUE, RIGHT INTO ALICE STREET, RIGHT INTO MARKET ROAD AND PROCEED TO RANKO1/50 ON MARKET ROAD AND RETURN SUBSTANTIALLY ALONG THE SAME ROUTE IN REVERSE.

5.6. FROM M4 LEFT INTO MOORE ROAD OFF RAMP INTO WARWICK "AVENUE, RIGHT INTO ALICE STREET, RIGHT INTO GREYSTREET, RIGHT INTO QUEEN STREET AND PROCEED TO RANK ON QUEEN OUTSIDE THE CATHEDRAL, RANK101 AND RETURN SUBSTANTIALLY ALONG THE SAME ROUTE IN

12.6 21004R21004R00049788 - CAHRTER SERVICE

ENOUTH ENDOUTH ON THE SERVICE

FROM KWAMNYANDU TAXI RANK TO POINTS WITHIN THE PROVINCE OF KWAZULU-NATAL ONLY. NO PICKING UP OR SETTING DOWN OF PASSENGER EN ROUTE.



LGKZNG09-2022-JUN

REGION: ALL

1)	Application Number: APP0140786
----	--------------------------------

Applicant: MA SAYED ID NO. 8704015109084 Association: NOT AVAILABLE 3)

Existing Licence Holder: J SAYED ID NO. 6206075008083 5)

Type of application: DECEASED TRANSFER AND NEW OPERATING LICENCE 7)

Vehicle Type: METERED TAXI

Region: UMGUNGUNDLOVU 11)

Gazette Number: LGKZNG09-2022-JUN 2)

Applicant Address: 38 ALLANDALE DRIVE PIETERMARITZBURG 4)

Existing Licence Holder Address: 38 PLYMOTH RD PMBURG 6)

3201

 $\textbf{Operating Licence Number:} \ LGKZN0404000248$

1 X 0-8 (SEATED) + 0 (STANDING) 10)

KZPRERC2786887 - CHARTER SERVICEFROM LONGMARKET STREET TAXI RANK IN PIETERMARITZBURG TO POINTS WITHIN A 25 KILOMETRES RADIUS THEREFROM AND RETURN TO LONGMARKET STREET TAXI RANK IN PIETERMARITZBURG. 12.1



LGKZNG09-2022-JUN

REGION: ALL

 Application Number: APP01407. 	87
---	----

Applicant: MA SAYED ID NO. 8704015109084 Association: NOT AVAILABLE 3)

Existing Licence Holder: J SAYED ID NO. 6206075008083 5)

Type of application: DECEASED TRANSFER AND NEW OPERATING LICENCE 7)

Vehicle Type: METERED TAXI

Region: UMGUNGUNDLOVU 11)

Gazette Number: LGKZNG09-2022-JUN 2)

Applicant Address: 38 ALLANDALE DRIVE PIETERMARITZBURG 4)

Existing Licence Holder Address: 38 PLYMOTH RD PMBURG 6)

3201

Operating Licence Number: LGKZN0404000254

1 X 0-8 (SEATED) + 0 (STANDING) 10)

KZPRERC2786887 - CHARTER SERVICEFROM LONGMARKET STREET TAXI RANK IN PIETERMARITZBURG TO POINTS WITHIN A 25 KILOMETRES RADIUS THEREFROM AND RETURN TO LONGMARKET STREET TAXI RANK IN PIETERMARITZBURG. 12.1



GAZETTE

LGKZNG09-2022-JUN

REGION: ALL

Applicant: MA SAYED ID NO. 8704015109084 Association: NOT AVAILABLE 3)

Existing Licence Holder: J SAYED ID NO. 6206075008083 5)

12.1

Type of application: DECEASED TRANSFER AND NEW OPERATING LICENCE 7)

Region: UMGUNGUNDLOVU 11)

Vehicle Type: METERED TAXI

Gazette Number: LGKZNG09-2022-JUN

Applicant Address: 38 ALLANDALE DRIVE PIETERMARITZBURG 4)

6)

Existing Licence Holder Address: 38 PLYMOTH RD PMBURG 3201

 $\textbf{Operating Licence Number:} \ \mathsf{LGKZN0404000263}$

1 X 0-8 (SEATED) + 0 (STANDING) 10)

KZPRERC2786887 - CHARTER SERVICEFROM LONGMARKET STREET TAXI RANK IN PIETERMARITZBURG TO POINTS WITHIN A 25 KILOMETRES RADIUS THEREFROM AND RETURN TO LONGMARKET STREET TAXI RANK IN PIETERMARITZBURG.

This gazette is also available free online at www.gpwonline.co.za



LGKZNG09-2022-JUN

REGION: ALL

Applicant: MA SAYED ID NO. 8704015109084 Association: NOT AVAILABLE 3)

Existing Licence Holder: J SAYED ID NO. 6206075008083 5)

Type of application: DECEASED TRANSFER AND NEW OPERATING LICENCE 7)

Vehicle Type: METERED TAXI

Region: UMGUNGUNDLOVU 11)

Gazette Number: LGKZNG09-2022-JUN 2)

Applicant Address: 38 ALLANDALE DRIVE PIETERMARITZBURG 4)

Existing Licence Holder Address: 38 PLYMOTH RD PMBURG 6)

3201

Operating Licence Number: LGKZN0404000264

1 X 0-8 (SEATED) + 0 (STANDING) 10)



LGKZNG09-2022-JUN

REGION: ALL

Applicant: MA SAYED ID NO. 8704015109084 Association: NOT AVAILABLE 3)

Existing Licence Holder: J SAYED ID NO. 6206075008083 5)

Type of application: DECEASED TRANSFER AND NEW OPERATING LICENCE 7)

Vehicle Type: METERED TAXI

Region: UMGUNGUNDLOVU 11)

Gazette Number: LGKZNG09-2022-JUN 2)

Applicant Address: 38 ALLANDALE DRIVE PIETERMARITZBURG 4)

Existing Licence Holder Address: 38 PLYMOTH RD PMBURG 6)

3201

 $\textbf{Operating Licence Number:} \ \mathsf{LGKZN0404000293}$

1 X 0-8 (SEATED) + 0 (STANDING) 10)



LGKZNG09-2022-JUN

REGION: ALL

Applicant: MA SAYED ID NO. 8704015109084 Association: NOT AVAILABLE 3)

Existing Licence Holder: J SAYED ID NO. 6206075008083 5)

Type of application: DECEASED TRANSFER AND NEW OPERATING LICENCE 7)

Vehicle Type: METERED TAXI

Region: UMGUNGUNDLOVU 11)

Gazette Number: LGKZNG09-2022-JUN 2)

Applicant Address: 38 ALLANDALE DRIVE PIETERMARITZBURG 4)

Existing Licence Holder Address: 38 PLYMOTH RD PMBURG 6)

3201

 $\textbf{Operating Licence Number:} \ LGKZN0404000295$

1 X 0-8 (SEATED) + 0 (STANDING) 10)



LGKZNG09-2022-JUN

REGION: ALL

1	Application	Number:	APP0140796
---	-------------	---------	------------

Applicant: MA SAYED ID NO. 8704015109084 Association: NOT AVAILABLE 3)

Existing Licence Holder: J SAYED ID NO. 6206075008083 5)

Vehicle Type: METERED TAXI Region: UMGUNGUNDLOVU 11)

Type of application: DECEASED TRANSFER AND NEW OPERATING LICENCE 7)

10)

Gazette Number: LGKZNG09-2022-JUN 2)

Applicant Address: 38 ALLANDALE DRIVE PIETERMARITZBURG 4)

6)

Existing Licence Holder Address: 38 PLYMOTH RD PMBURG 3201

Operating Licence Number: LGKZN0404000294

1 X 0-8 (SEATED) + 0 (STANDING)



LGKZNG09-2022-JUN

REGION: ALL

Applicant: MA SAYED ID NO. 8704015109084 Association: NOT AVAILABLE 3)

Existing Licence Holder: J SAYED ID NO. 6206075008083 5)

Type of application: DECEASED TRANSFER AND NEW OPERATING LICENCE 7)

12.1

Vehicle Type: METERED TAXI

Region: UMGUNGUNDLOVU 11)

Gazette Number: LGKZNG09-2022-JUN 2)

Applicant Address: 38 ALLANDALE DRIVE PIETERMARITZBURG 4)

Existing Licence Holder Address: 38 PLYMOTH RD PMBURG 6)

3201

Operating Licence Number: LGKZN0404000261

1 X 0-8 (SEATED) + 0 (STANDING) 10)

KZPRERC2788063 - A) WITHIN A RADIUS OF50 (FIFTY) KILOMETRES FROM THE CITY HALL IN PIETERMARITZBURG.
B) ON CASUAL TRIPS FROM WITHIN THE AREA DESCRIBED IN (A) ABOVE TO ANY POINT BEYOND THAT AREA OR FROM ANY POINT BEYOND THAT ARE. TO ANY AREA TO ANY POINT WITHIN THAT AREA.



LGKZNG09-2022-JUN

REGION: ALL

1)	Application	n Number	: APP0140800
----	-------------	----------	--------------

Applicant: MA SAYED ID NO. 8704015109084 Association: NOT AVAILABLE 3)

Existing Licence Holder: J SAYED ID NO. 6206075008083 5)

Type of application: DECEASED TRANSFER AND NEW OPERATING LICENCE 7)

Vehicle Type: METERED TAXI

Region: UMGUNGUNDLOVU 11)

Gazette Number: LGKZNG09-2022-JUN 2)

Applicant Address: 38 ALLANDALE DRIVE PIETERMARITZBURG 4)

Existing Licence Holder Address: 38 PLYMOTH RD PMBURG 6)

3201

 $\textbf{Operating Licence Number:} \ LGKZN0404000292$

1 X 0-8 (SEATED) + 0 (STANDING) 10)



LGKZNG09-2022-JUN

REGION: ALL

Application Number: APP0140836

Applicant: NW GASA 3) ID NO. 8303175520089 Association: NOT AVAILABLE

Existing Licence Holder: NOT APPLICABLE 5)

ID NO. NOT APPLICABLE

Type of application: NEW OPERATING LICENCE

Vehicle Type: OTHER

Region: ETHEKWENI AND ILEMBE 11)

2) Gazette Number: LGKZNG09-2022-JUN

4) **Applicant Address:** CATO RIDGE 3680

Existing Licence Holder Address: NOT APPLICABLE 6)

8) Operating Licence Number: NOTAVAILABLE

1 X 15 (SEATED) + 0 (STANDING) 10)

KZPRERC2869011 - SCHOLARS AND THEIR PERSONAL EFFECTS:
NO.35205 NDOKWENI ROAD TO TWINKLE STAR PRIMARY SCHOOL
FROM HOUSE NO.35205 NDOKWENI ROAD DRIVE STRAIGHT ABOUT 700M TURN RIGHT AT T-JUNCTION AND STOP AT HOUSE NO13764 FREDVILLE 12.1 FROM HOUSE NO.35205 NDOKWENI ROAD DRIVE STRAIGHT ABOUT 700M TURN RIGHT AT T-JUNCTION AND STOP AT HOUSE NO.3764 FREDVILLE ROAD TO PICK UP 3 LEARNERS, TURN LEFT TO MANXUMALO PLACE STOP AT THE FOURTH HOUSE NO.72136 TO PICK UP 2 LEARNERS MAKE A U-TURN BACK TO MANXUMALO PLACE AT T-JUNCTION STOP AND PICK UP 1 LEARNER AT NO.53864 TURN LEFT TO JOIN LAYBY ROAD GO UP THE ROAD AND STOP AT NO.1239 MASHASHA ROAD TO PICK UP 2 LEARNERS PROCEED WITH LAYBY ROAD, TURN LEFT AT PANEKENI ROAD TO PICK UP 2 LEARNERS AT NO.3785 TAKE A U-TURN BACK TO LAYBY ROAD TURN LEFT, DRIVE STRAIGHT UP THE HILL UNTIL YOU REACH RED CONTAINER, STOP AT NØ857 AND PICK UP 2 LEARNERS PROCEED ON LAYBY ROAD UNTIL YOU REACH A CIRCLE NEXT TO XIMBA PRIMARY STOP AT HOUSE NO.8765 TO PICK UP 2 LEARNERS DRIVE STRAIGHT USING LAYBY ROAD AND STOP AT HOUSE NO.8768 TO PICK UP 1 LEARNER GO STRAIGHT WITH LAYBY ROAD UNTIL I REACH A T.JUNCTION TURN LEFT TO ROAD, DRIVE STRAIGHT TO THE SECOND T-JUNCTION AND TURN RIGHT TO JOIN OLD MAIN ROAD DRIVE STRAIGHT AND TURN RIGHT TO JOIN N.3 TO PMB MERGE ONTO N.3, TAKE EXIT 77 TO 56 NEW ENGLAND ROAD TOWARDS PMB, THE ROUND ABOUT TAKE A SECOND EXIT ONTO SURREY ROAD BOUTZKM TURN RIGHT ONTO LANGALIBALELE STREET TO REACH TWINKLE STAR PRIMARY SCHOOL. USE THE SAME ROUTE AND PICK UP 1 LEARNERS TO RAKE THE ROAD COLL. USE THE SAME ROUTE AND PICK UP LEARNERS TO TAKE THEM BACK HOME.



LGKZNG09-2022-JUN REGION: ALL

1)	Application Number: APP0140838	2)	Gazette Number: LGKZNG09-2022-JUN	
3)	Applicant: C NXELE	4)	Applicant Address:	
	ID NO. 9309265672085 Association: MAHLABATHINI-ULUNDI TRANS. ASSOCIATION		P O BOX 84 MAHLABATHINI 3865	
5)	Existing Licence Holder: MN NXELE ID NO. 5712315409081	6)	Existing Licence Holder Address: PO BOX 84 MAHLABATHINI 3865	
7)	Type of application: DECEASED TRANSFER AND NEW OPERATING LICENCE	8)	Operating Licence Number: LGKZN0803000663	
9)	Vehicle Type: MINIBUS	10)	1 X 15 (SEATED) + 0 (STANDING)	
11)	Region: ZULULAND			
12.1	2206YH21004R10051909 - ULUNDI TO DURBAN			
	FROM ULUNDI PLAZA TAXI RANK JOIN PRINCESS MAGOGO ROAD AND JOIN R66, PROCEED LEFT ALONG R66 UNTIL JOINING DOKODWENI RAM PLAZA STRAIGHT INTO N3. PROCEED ALONG N3 UNTIL DURBAN, TURN LEFT INTO ALICE STREET AND OFF-LOAD, TURN RIGHT UMNGENI ROAD (R102) AND TURN RIGHT INTO OSBORNE TAXI RANK (DURBAN STATION) OFF-LOAD AND LOAD, PROCEED WITH STAMFORT HILL ROAD AND TURN RIGHT INTO ARGYLE STREET (M4) NORTH COAST, TURN LEFT INTO UMHLANGA RIDGE INTO N2 NORTH OR PROCEED WITH M4 NORTH AND JOIN N2 NORTH AT BALLITO JUNCTION. RETURN TO ULUNDI PLAZA TAXI RANK USING THE SAME ROUTE.			
12.2	2206YH2207XJ10051905 - ULUNDI TO EMPANGENI FROM ULUNDI PLAZA TAXI RANK JOIN PRINCESS MAGOGO ROAD AND PROCEED TO KIND DINIZULU HIGHWAY (R66) AND JOIN R34 AND TURN INTO BIYELA STREET TO OK TAXI RANK, OFFLOADING AND LOADING , REJOIN R34 TO MAXWELL OLD TAXI RANK LOAD AND OFF-LOAD. RETURN TO ULUND PLAZA TAXI RANK USING THE SAME ROUTE.			
12.3	2206YH2207J510051907 - ULUNDI TO VRYHEID			
	FROM ULUNDI PLAZA TAXI RANK JOIN PRINCESS MAGOGO ROAD AND PROPROCEED ALONG THE ROAD INTO VRYHEID AND JOIN CHURCH STREET IN STRETCH CRESCENT STREET DIRECT TO THE RAILWAY STATION TAXI RAI	ITO VRY	HEID PLAZA TAXI RANK, OFF-LOAD AND LOAD. PROCEED TO	
12.4	2206YH22076I10051908 - ULUNDI TO NONGOMA			
	FROM ULUNDI PLAZA TAXI RANK JOIN PRINCESS MAGOGO ROAD AND PROCEED TO KIND DINIZULU HIGHWAY, TURN RIGHT INTO 186 AND PROCEED TO NONGOMA, OFF-LOAD AND LOAD. RETURN TO ULUNDI PLAZA TAXI RANK USING THE SAME ROUTE.			
12.5	2206YH2209QU10051910 - ULUNDI TO MANDINI			
	FROM ULUNDI PLAZA TAXI RANK JOIN PRINCESS MAGOGO ROAD AND JOIN GINGINDLOVU, TURN RIGHT INTO MANDINI ROAD AND PROCEED TO MAND SAME ROUTE.			
12.6	2206YH11008Z10051912 - ULUNDI TO JOHANNESBURG			
	FROM ULUNDI PLAZA TAXI RANK JOIN PRINCESS MAGOGO ROAD AND JOIN PASSING VOLKRUST AND JOIN 18 NORTH AND TURN LEFT INTO VOSLOORI EAST TURNING INTO RISSIK STREET PROCEED AND TURN RIGHT INTO DE TAXI RANK, OFF-LOAD AND LOAD. RETURN TO ULUNDI PLAZA TAXI RANK I	US TAXI VILLIERS	RANK, OFFLOAD AND REJOIN 18 NORTH. JOIN M1 NORTH INTO M2 STREET AND TURN LEFT INTO WANDERERS STREET, PARK CITY	
12.7	2206YH2207EP10051913 - ULUNDI TO NKANDLA			
	FROM ULUNDI PLAZA TAXI RANK JOIN PRINCESS MAGOGO ROAD AND JOIN PROCEED TO NKANDLA TAXI RANK, OFF-LOAD AND LOAD. RETURN TO UL			
12.8	2206YH2206YH00051915 - ULUNDI TO NQUTHU VIA BABANANGO			
	FROM ULUNDI PLAZA TAXI RANK JOIN PRINCESS MAGOGO ROAD AND JOIN R66 SOUTH AND JOIN R68 TO BABANANGO, OFF-LOAD AT BABANANGO TAXI RANK. PROCEED ALONG R68 TO NQUTHU TAXI RANK, OFF-LOAD AND LOAD. RETURN BACK TO ULUNDI PLAZA TAXI RANK USING THE SAME ROUTE.			

11)



GAZETTE

LGKZNG09-2022-JUN

REGION: ALL

Application Number: APP0140839

Applicant: EM SINDANE ID NO 7004255545084

Association: ST WENDOLINS KLAARWATER TAXI OWNERS ASS.

Existing Licence Holder: NOT APPLICABLE 5)

ID NO. NOT APPLICABLE

Type of application: NEW OPERATING LICENCE

Region: DURBAN WEST

Vehicle Type: MINIBUS

12.1 2206R62206RK00051171 - ST WENDOLINS TO PINETOWN 8) Operating Licence Number: LGKZN1503000470 10) 1 X 15 (SEATED) + 0 (STANDING)

Existing Licence Holder Address:

Gazette Number: LGKZNG09-2022-JUN

Applicant Address:

ST WENDOLINS

NOT APPLICABLE

FROM APPROVED TAXI RANK IN ST WENDOLINS TURN RIGHT INTO MI (RICHMOND ROAD) TURN LEFT INTO ABBOT FRANCIS ROAD, TURN RIGHT INTO HOSPITAL ROAD, LEFT INTO MARIANHILL HOSPITAL TAXI RANK AND BACK INTO HOSPITAL ROAD, TURN LEFT INTO ABBOT FRANCIS ROAD, TURN LEFT INTO M1 (RICHMOND ROAD) TURN LEFT INTO WESTMEAD ROAD, TURN RIGHT INTO CLARK ROAD, TURN RIGHT INTO CLARK ROAD, TURN RIGHT INTO ALEXANDER ROAD, TURN LEFT INTO M1 (RICHMOND ROAD) BECOMING OLD MAIN ROAD, TURN RIGHT INTO ANDERSON ROAD STRAIGHT INTO ANDERSON TAXI RANK AND BACK TO ST WENDOLINS TAXI RANK

2)

4)

6)

FROM ST WENDOLINS TAXI RANK ALONG KLAARWATER ROAD TO KLAARWATER, TURN RIGHT INTO INTAKE ROAD, TURN LEFT INTO MI (RICHMOND ROAD), TURN LEFT INTO ABBOT FRANCIS ROAD, TURN RIGHT INTO HOSPITAL ROAD, LEFT INTO MARIANHILL HOSPITAL TAXI RANK AND BACK INTO HOSPITAL ROAD, TURN LEFT INTO ABBOT FRANCIS ROAD, TURN LEFT INTO MI (RICHMOND ROAD) TURN LEFT INTO WESTMEAD ROAD, TURN RIGHT INTO CIRCUIT ROAD, TURN RIGHT INTO CLARK ROAD, TURN RIGHT INTO ALEXANDER ROAD, TURN LEFT INTO MI (RICHMOND ROAD) BECOMING OLD MAIN ROAD, TURN RIGHT INTO ANDERSON ROAD STRAIGHT INTO ANDERSON TAXI RANK AND BACK TO KLAARWATER TAXI RANK AND ST WENDOLINS TAXI RANK

FROM ST WENDOLINS TAXI RANK INTO KLAARWATER ROAD, RIGHT INTO DERMAT ROAD TO LUGANDA, TURN LEFT INTO INTAKE ROAD, TURN LEFT INTO M1 (RICHMOND ROAD), TURN LEFT INTO ABBOT FRANCIS ROAD, TURN RIGHT INTO HOSPITAL ROAD, LEFT INTO MARIANHILL HOSPITAL TAXI RANK AND BACK INTO HOSPITAL ROAD, TURN LEFT INTO ABBOT FRANCIS ROAD, TURN LEFT INTO M (RICHMOND ROAD) TURN LEFT INTO WESTMEAD ROAD, TURN RIGHT INTO CIRCUIT ROAD, TURN RIGHT INTO CLARK ROAD, TURN RIGHT INTO ALEXANDER ROAD, TURN LEFT INTO MI (RICHMOND ROAD) BECOMING OLD MAIN ROAD, TURN RIGHT INTO ANDERSON ROAD STRAIGHT INTO ANDERSON TAXI RANK AND BACK INTO LUGAND TAXI RANK KLAARWATER TAXI RANK AND ST WENDOLINS TAXI RANK.

FROM ST WENDOLINS TAXI RANK TO WELDEDATCH WEST INTO DERMAT ROAD TURN RIGHT TO THORNTREE AVENUE JOINING SAVANNA DRIVE, TURN LEFT INTO M1 (RICHMOND ROAD) TURN LEFT INTO ABBOT FRANCIS ROAD, TURN RIGHT INTO HOSPITAL ROAD, LEFT INTO MARIANHILL HOSPITAL TAX RANK AND BACK INTO HOSPITAL ROAD, TURN LEFT INTO ABBOT FRANCIS ROAD, TURN LEFT INTO M (RICHMOND ROAD) TURN LEFT INTO WESTMEAD ROAD, TURN RIGHT INTO CIRCUIT ROAD, TURN RIGHT INTO CLARK ROAD, TURN RIGHT INTO ALEXANDER ROAD, TURN LEFT INTO MI (RICHMOND ROAD) BECOMING OLD MAIN ROAD.

12.2 2206R621004R00048151 - ST WENDOLINS - DURBAN VIA JACOBS

> FROM ST WENDOLINS TAXI RANK TO WELBEDATCH WEST INTO DERMAR ROAD TURN RIGHT INTO THORNTREE AVENUE JOINING SAVANNA DRIVE. TURN RIGHT INTO M1 (HIGGINSON HIGHWAY), TURN LEFT INTO SOUTH COAST ROAD (RIO2) TURN RIGHT INTO BARRIER LANE, TURN LEFT INTO QUALITY STREET, TURN RIGHT INTO M4 PROCEED TO DURBAN, TURN LEFT INTO SMITH STREET, TURN RIGHT INTO WARWICK AVENUE TAXI RANK NO.107 WARWICK AVENUE AND RETURN TO ST WENDOLINS TAXI RANK.

12.3 2206R62209WC00048152 - ST WENDOLINS TO ISIPINGO

> FROM ST WENDOLINS TAXI RANK TO WELBEDACTH WEST INTO DERMAT ROAD TURN RIGHT INTO THORNTREE AVENUE JOINING SAVANNA DRIVE TURN RIGHT INTO M1 (HIGGINSON HIGHWAY), TURN LEFT INTO SOUTH COAST ROAD (R102) TURN LEFT INTO PRINCE MCWAYIZENI DRIVE, LEFT INTO OLD MAIN ROAD (M35), RIGHT ALEXANDER AVENUE INTO TAXI RANK AND BACK TO WELBEDATCH WEST AND ST WENDOLINS TAXI RANK.

12.4 2206R621004R00048150 - ST WENDOLINS TO DURBAN

2.1 FROM APPROVED TAXI RANK IN ST WENDOLINS, TURN RIGHT INTO MI (RICHMOND ROAD) TURN RIGHT INTO N3 TURN LEFT INTO OLD DUCHT ROAD, TURN RIGHT INTO MARKET ROAD, RIGHT INTO SERVICE ROAD BEHIND ENGLISH MARKET, RIGHT INTO WARWICK AVENUE RANK NO107 AND

2.2 FROM ST WENDOLINS TAXI RANK ALONG KLAARWATER ROAD TO KLAARWATER, TURN LEFT INTO M (RICHMOND ROAD) TURN RIGHT INTO N3
TURN LEFT INTO OLD DUTCH ROAD, JOINING ALICE STREET TURN RIGHT INTO SOLDIERS WAY, RIGHT INTO PINE STREET, TURN RIGHT INTO RUSSEL
STREET, TURN LEFT INTO LEOPOLD STREET, LEFT MARKET ROAD, RIGHT SERVICE ROAD TO ENGLISH MARKET, RIGHT INTO WARWICK AVENUE RANK NO.107 AND BACK TO KLAARWATER AND ST WENDOLINS TAXI RANK

2.3 FROM ST WENDOLINS TAXI RANK ALONG KLAARWATER ROAD, DERMAT ROAD TO LUGANDA, TURN LEFT INTO INTAKE ROAD, TURN LEFT MI TURN RIGHT INTO N3, TURN LEFT INTO OLD DUTCH ROAD, RIGHT MARKET ROAD, RIGHT SERVICE ROAD BEHIND ENGLISH MARKET, TURN LEFT INTO WARWICK PLACE PROCEED TO TAXI RANK NO.107 AND BACK TO LUGANDA AND ST WENDOLINS TAXI RANK.

2.4 FROM ST WENDOLINS TAXI RANK TO WELBEDATCH WEST INTO DERMAT ROAD TO LUGANDA TURN RIGHT INTO THORNTREE AVENUE JOINING SAVANNA DRIVE, TURN RIGHT INTO M, TURN LEFT INTO HANS DETTMAN HIGHWAY (M94) INTO LIMPUS ROAD, LEFT INTO (M5) UNDERWOOD ROAD, TURN RIGHT MIS, TURN LEFT INTO OLD DUTCH ROAD, RIGHT MARKET ROAD, RIGHT SERVICE ROAD BEHIND ENGLISH MARKET, RIGHT INTO WARWICK AVENUE TAXI RANK NO107 AND BACK TO WELBEDATCH WEST AND ST WENDOLINS TAXI RANK.



LGKZNG09-2022-JUN

REGION: ALL

Application Number: APP0140843

3) Applicant: SR NGCONGO ID NO. 8209245657084

Association: MTWALUME TAXI ASSOCIATION

Existing Licence Holder: KC GUMEDE ID NO. 7311030515088 5)

Type of application: NORMAL TRANSFER

Vehicle Type: MINIBUS

Region: UGU-OGWINI 11)

Gazette Number: LGKZNG09-2022-JUN 2)

Applicant Address: 4) PO BOX 46413 HIBBERDENE

Existing Licence Holder Address: 6) P O BOX 59955

HIBBERDENE

8) Operating Licence Number: LGKZN1003000442

10) 1 X 15 (SEATED) + 0 (STANDING)

12.1 2206LS22067A10047684 - MTWALUME TO PORT SHEPSTONE

> 1.2 FROM MTWALUME TAXI RANK, ALONG OLD MAIN ROAD PORT SHEPSTONE AND HIBBERDENE TURN LEFT INTO HIBBERDENE SPAR TAXI RANK DROP AND PICK UP THEN TURN LEFT INTO PORT SHEPSTONE OLD MAIN ROAD ALONG RIGHT TURN INTO BAISLY STREET RIGHT TURN INTO CONNOR STREET ALONG LEFT TURN INTO REYNOLD STREET ALONG LEFT TURN INTO NELSON MANDELA AVENUE ALONG RIGHT TURN INTO PORT SHEPSTONI TAXI RANK.

ALONG OLD MAIN ROAD, RIGHT TURN INTO ANGLICAN CHURCH ROAD ALONG LEFT TURN INTO NELSON MANDELA AVENUE ALONG RIGHT TURN INTO PORT SHEPSTONE TAXI RANK OR ALONG MARBURGH ROAD INTO FACTORIES DROP AND PICK BACK INTO PORT SHEPSTONETAXI RANK.

12.2 2206LS22066V10047685 - MTWALUME TO UMZINTO

> FROM MTWALUME ALONG OLD MAIN ROAD UMZINTO RIGHT TURN INTO MTWALUME STATION NO79,LEFT TURN INTO N2 FREEWAY LEFT TURN INTO IFAFA BEACH NO.84 DROP AND PICK UP BACK TO N2 FREEWAY ALONG LEFT TURN INTO PARK RYNIE UMZINTO104 ALONG WEST OF PARK RYNIE TO UMZINTO, RIGHT TURN INTO UMZINTO ALONG LEFT TURN INTO UMZINTO TAXI RANK.

-OR-

FROM MTWALUME TAXI RANK LEFT TURN INTO UMZINTO OLD MAIN ROAD ALONG LEFT TURN INTO ESPERANZA MAIN ROAD TO UMZINTO ALONG RIGHT INTO UMZINTO MAIN ROAD ALONG RIGHT TURN INTO UMZINTO TAXI RANK OR RIGHT TURN INTO PARK RYNIE OLD MAIN ROAD ALONG SCOTTBURGH HOSPITAL RIGHT TURN INTO SCOTTBURGH HOSPITAL RIGHT TURN INTO SCOTTBURGH TAXI RANK DROP OFF OR ALONG PENNINGTON DROP OFF RENISHAW STATION BACK TO UMZINTO TAXI RANK.

RETURN JOURNEY

ALONG MAIN ROAD UMZINTO LEFT TURN INTO PARK RYNIE ROAD RIGHT TURN INTO N2 FREEWAY ALONG LEFT TURN INTO IFAFA BEACH84 DROP BACK INTO N2 FREEWAY LEFT TURN INTO UMZUMBE RIGHT TURN ALONG MTWALUME79 LEFT TURN INTO PORT SHEPSTONE OLD MAIN ROAD ALONG RIGHT TURN INTO MTWALUME TAXI RANK.

RETURN FROM UMZINTO TAXI RANK ALONG MAIN ROAD RIGHT TURN INTO HIBBERDENE OLD MAIN ROAD ALONG RIGHT TURNS MTWALUME TAXI RANK

12.3 22064C22063V00047687 - MTWALUME TO HIBBERDENE

ALONG MTWALUME TAXI RANK TO HIBBERDENE LEFT TURN INTO UMZINTO OLD MAIN ROAD, RIGHT TURN INTO MTWALUME STATION PRIGHT TURN INTO N2 FREEWAY ALONG LEFT TURN INTO HIBBERDENE SPAR TAXI RANK.

12.4 22064C22063U00047688 - 1.7 FROM MTWALUME TAXI RANK TO UMZUMBE

ALONG ISIPOFU ROAD P73 ALONG LEFT TURN INTO PEAKSTONE D895, ALONG LEFT TURN MSWILILI D946, ALONG RETURN FROM KWAHLONGWA STORE PICK AND DROP BACK TO MORRISONS CLINIC TAXI RANK D949 LEFT TURN INTO ETSHENI D950 PICK AND DROP ALONG KWAHLONGWA TRIBAL AUTHORITY TO HIBBERDENE.

AUTHORITY TO THIS ENGLISE.
-ORALONG KWAHLONGWA TRIBAL AUTHORITY ROAD RIGHT TURN INTO PORT SHEPSTONE OLD MAIN ROAD RIGHT TURN INTO BAISLY STREET ALONG
ALONG KWAHLONGWA TRIBAL AUTHORITY ROAD RIGHT TURN INTO PORT SHEPSTONE TAXI RANK.

USE THE SAME ROUTES AS ABOVE. ALL LOCAL ROUTES DROP AND PICK UPS.

22064C21004R10049099 - MTWALUME TO DURBAN METRO

FROM MTWALUME TAXI RANK, TURTON, ALONG ISIPOFU ROAD UP TO THE N2 ALONG THE N2, INTO M4 (ALBERT LUTHULI FREEWAY), LEFT INTO MOORE ROAD OFF-RAMP, RIGHT INTO WARWICK AVENUE, LEFT INTO ETNA LANE AND PROCEED TO AN APPROVED TAXI RANK AT THE CORNER OF CANONGATE ROAD AND WARWICK AVENUE AND RETURN AS PERI.1.

FROM AN APPROVED TAXI RANK AT THE CORNER OF WARWICK AVENUE AND CAONGATE ROAD, LEFT INTO WARWICK AVENUE, RIGHT INTO ALICE STREET, RIGHT INTO MARKET ROAD, LEFT INTO MOORE ROAD, INTO M4 (ALBERT LUTHULI FREEWAY) ALONG THE M4, INTO THE M2 AND PROCEED AS DESCRIBED IN 1, TO THE MTWALUME TAXI RANK.



LGKZNG09-2022-JUN REGION: ALL

| 12.6 | 22064C2100HE00049100 - MTWALUME TO PORT SHEPSTONE

FROM MTWALUME TAXI RANK, ALONG ISIPOFU ROAD TO OLD MAIN ROAD (PORT SHEPSTONE AND HIBBERDENE) LEFT INTO HIBBERDENE SPAR TAXI RANK (DROP AND PICK UP) LEFT INTO PORT SHEPSTONE OLD MAIN ROAD, TURN RIGHT INTO BAISLY STREET, RIGHT INTO CONNOR STREET, LEFT INTO REYNOLD STREET, LEFT INTO NELSON MANDELA AVENUE, RIGHT INTO PORT SHEPSTONE TAXI RANK. IOR

ALONG MAIN ROAD, RIGHT INTO ANGLICAN CHURCH ROAD, LEFT INTO NELSON MANDELA AVENUE, RIGHT INTO PORT SHEPSTONE TAXI RANK.

OI. ALONG MARBURGH ROAD INTO INDUSTRIAL AREA, DROP AND PICK AND RETURN INTO PORT SHEPSTONE TAXI RANK ALONG THE SAME ROUTE.

RETURN JOURNEY

ALONG NELSON MANDELA AVENUE RIGHT INTO REYNOLD STREET, LEFT INTO ACKEN STREET LEFT INTO DURBAN OLD MAIN ROAD TO HIBBERDENE AND INTO ISIPOFU OLD MAIN ROAD TO UMZUMBE MAGESTERIAL DISTRICT COURT AT TURTON INTO MTWALUME TAXI RANK.

LEFT INTO ISIPOFU ROAD TO MABHELENI SHAYA MOYA TAXI RANK, DROP AND PICK UP, AND RETURN TO MTWALUME TAXI RANK.

FROM MTWALUME TAXI RANK ALONG KWAHLONGWA TRIBAL AUTHORITY ROAD, RIGHT INTO PORT SHEPSTONE OLD MAIN ROAD, RIGHT INTO BAISLY STREET, LEFT INTO CONNOR STREET ALONG RIGHT INTO REYNOLD STREET INTO PORT SHEPSTONE TAXI RANK AND RETURN ALONG SAME ROUTE INTO REVERSE.

12.7 22064C22066V10049101 - MTWALUME TO UMZINTO

FROM MTWALUME TAXI RANK ALONG ISIPOFU OLD MAIN ROAD TO UMZINTO, RIGHT INTO MTWALUME STATION, NO79, LEFT INTO N2 FREEWAY, LEFT INTO IFAFA BEACH, NO R84 (DROP AND PICK UP) AND RETURN TO N2 FREEWAY, ALONG N2, LEFT INTO PARK RYNIE AND PROCEED TO UMZINTO ALONG R104 WEST, RIGHT INTO UMZINTO AND PROCEED TO UMZINTO TAXI RANK.

FROM MTWALUME TAXI RANK LEFT INTO AND ALONG UMZINTO OLD MAIN ROAD, LEFT INTO ESPERANZA MAIN ROAD TO UMZINTO, RIGHT INTO UMZINTO MAIN ROAD AND PROCEED RIGHT INTO UMZINTO TAXI RANK.

OR RIGHT INTO PARK RYNIE OLD MAIN ROAD AND PROCEED TO SCOTTBURGH HOSPITAL, RIGHT TURN INTO SCOTTBURGH TAXI RANK, DROP OFF, AND PROCEED ALONG THE SAME ROUTE TO UMZINTO.

RETURN JOURNEY:

ALONG MAIN ROAD, R104 FROM UMZINTO, LEFT INTO PARK RYNIE ROAD RIGHT INTO NO FREEWAY, LEFT INTO IFAFA BEACH, 184 DROP AND RETURN INTO NO FREEWAY, LEFT INTO UMZUMBE RIGHT TURN ALONG MTWALUME WEST SIDE OF MTWALUME 179 LEFT INTO PORT SHESPTONE OLD MAIN ROAD ALONG ISIPOFU ROAD, RIGHT INTO MTWALUME TAXI RANK.

FROM UMZINTO TAXI RANK ALONG MAIN ROAD RIGHT TURN INTO HIBBERDENE OLD MAIN RIGHT INTO MTWALUME TAXI RANK.

Printed by and obtainable from the Government Printer, Bosman Street, Private Bag X85, Pretoria, 0001. Contact Centre Tel: 012-748 6200. eMail: info.egazette@gpw.gov.za Publications: Tel: (012) 748 6053, 748 6061, 748 6065