

Vol: 16

KwaZulu-Natal Province KwaZulu-Natal Provinsie Isifundazwe saKwaZulu-Natali

Provincial Gazette • Provinsiale Koerant • Igazethi Yesifundazwe

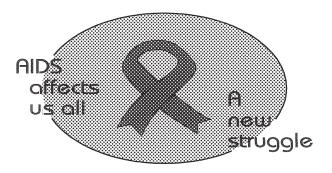
(Registered at the post office as a newspaper) • (As 'n nuusblad by die poskantoor geregistreer) (Irejistiwee njengephephandaba eposihhovisi)

PIETERMARITZBURG

28 JULY 2022 28 JULIE 2022

Part 1 of 3

We all have the power to prevent AIDS



Prevention is the cure

AIDS HEWUNE

No: 2434

0800 012 322

DEPARTMENT OF HEALTH

N.B. The Government Printing Works will not be held responsible for the quality of "Hard Copies" or "Electronic Files" submitted for publication purposes





IMPORTANT NOTICE:

THE GOVERNMENT PRINTING WORKS WILL NOT BE HELD RESPONSIBLE FOR ANY ERRORS THAT MIGHT OCCUR DUE TO THE SUBMISSION OF INCOMPLETE / INCORRECT / ILLEGIBLE COPY.

No future queries will be handled in connection with the above.

Contents

	Ga	zette	Page
No.	1	Vo.	No.
	MUNICIPAL NOTICES • MUNISIPALE KENNISGEWINGS		
198	Local Government: Municipal Systems Act (32/2000): Newcastle Municipality: Standing Rules and Orders for Council Meetings and its Committees	2434	3
199	Local Government Municipal Property Rates Act, 2004: Newcastle Municipality: Assessment of General Rates for the Financial Year 2022/2023	2434	44
200	Local Government Municipal Property Rates Act, of 2004: Umvoti Municipality: Resolution Levying Property Rates for the Financial Year 1 July 2022 to 30 June 2023	2434	51
	PROVINCIAL NOTICES • PROVINSIALE KENNISGEWINGS		
270	Road Carrier Permits: KwaZulu-Natal	2434	53

MUNICIPAL NOTICES • MUNISIPALE KENNISGEWINGS

MUNICIPAL NOTICE 198 OF 2022



NEWCASTLE MUNICIPALITY

STANDING
RULES AND
ORDERS FOR
COUNCIL
MEETINGS
AND ITS
COMMITTEES

BY-LAW

Standing rules of order for council meetings and its committees

RULES AND ORDERS OF COUNCIL MEETINGS AND COMMITTEES OF THE NEWCASTLE COUNCIL BY-LAW

Be it enacted by the Council of the **Newcastle** Municipality, in terms of section 156(2) of the Constitution of the Republic of South Africa, 1996, read with section 11(3)(m) of the Local Government: Municipal Systems Act, 2000 (Act No. 32 of 2000), as follows:

ARRANGEMENT OF SECTIONS

Section

CHAPTER 1

1. Definitions

CHAPTER 2

APPLICATION AND INTERPRETATION OF RULES AND ORDERS

- 2. Application of these Rules and Orders
- 3. Interpretation of these Rules and Orders

CHAPTER 3

FREQUENCY, ADMISSION OF PUBLIC ABD NOTICE OF MEETINGS

- 4. Council meetings
- 5. Admission of public
- 6. Notice to attend an ordinary council meeting
- Special meetings
- 8. Service of notices and agenda
- 9. Non-receipt of notice

QUORUM

	•	
10.	Ouerun	n

11. Cancellation and adjournment in absence of quorum

CHAPTER 5

ATTENDANCE

- 12. Attendance
- 13. Leave of absence
- 14. Non-attendance

CHAPTER 6

ADJOURNMENT

- 15. Adjourned meeting
- 16. Continuation meeting

CHAPTER 7

PROCEEDINGS

- 17. Speaker and chairpersons of meetings
- 18. Minutes
- 19. Order of business
- 20. Confirmation of minutes of previous meeting
- 21. Deputations
- 22. Reports
- 23. Motions
- 24. Questions
- 25. Supply of information to councillors
- 26. General matters of an urgent nature
- 27. Interpretation
- 28. In-committee

CHAPTER 8

110		~
VO	 IN.I	F

- 29. Decisions by voting
- 30. Method of voting
- 31. Dissenting votes and Abstention

REVOCATION OF COUNCIL AND COMMITTEE RESOLUTIONS

- 32. Revocation of council resolutions
- 33. Revocation of committee resolutions
- 34. Opportunity to speak
- 35. Relevance
- 36. Length of speeches
- 37. Councillors to speak only once

CHAPTER 10

DEBATE

- 38. Precedence of the speaker or chairperson
- 39. Points of order
- 40. Explanation
- 41. General conduct

CHAPTER 11

CONDUCT

42. Misconduct and Disorderly Conduct of a Councillor or persons other than Councillors

CHAPTER 12

COMMITTEES

43. Establishment of Sub-Committee

DISCLOSURE INTEREST

46. Declaration of Personal and Pecuniary Interest

CHAPTER 14

BREACH AND SANCTIONS

- 47. Breach
- 48. Sanction
- 49. Suspension of a Rule or Order
- 50. Use of council chamber
- 51. Adoption as by-law

CHAPTER 15

GENERAL PROVISIONS

- 52. Repeal of existing Rules and Orders
- 53. Short title and commencement

DEFINITIONS

Definitions

- 1. In these Rules and Orders, unless inconsistent with the context Äuthorised person" means an official of the municipality authorised by the Municipal Manager to perform a specific task in terms of these Rules and Orders;
 - "Budget" means the annual budget drawn up in terms of sections 16 and 17 of the Local Government: Municipal Finance Management Act N°. 56 of 2003;
 - "By-Law" means legislation passed by the Council of a municipality;
 - "Calendar Day" means a twenty-four hour day as denoted on the calendar;
 - "Chairperson" means a Councillor elected in a permanent or acting capacity to control and conduct any meeting of a Committee of Council;
 - "Committee" means an internal statutory structure or functionary committee established in terms of section 33 and 79 of the Local Government: Municipal Structures Act, No. 117 of 1998 or any other Committee established by the Council in terms of section 33 of the Local government: Municipal Structures Act;
 - "Constitution" means the Constitution of the Republic of South Africa, 1996
 - "Council" means
 - the Council of the Newcastle Municipality, exercising its legislative and executive authority through its municipal Council;
 - (b) its successor-in-title;
 - (c) a structure or person exercising a delegated power or carrying out an instruction, where any power in these Rules and Orders has been delegated or sub-delegated, or an instruction given, as contemplated in section 59 of the Systems Act; and
 - (d) a service provider fulfilling a responsibility under these Rules and Orders;
 - "Code of Conduct" means the Code of Conduct for Councillors contained in Schedule 7 of the Structure Act;
 - "Contact Details" means a physical address, postal address, electronic mail address,

telephone number, facsimile number and cellular phone number;

- "Councillor" means a member of a municipal Council;
- "Day" means any ordinary day other than a Saturday, Sunday or Public Holiday, except where otherwise stated:
- "Deputation" means a person or group of persons who wish to appear personally before the Council or a Committee of the council in order to address the council or Committee of the council:
- "Executive Committee" means the Council's Executive Committee established in terms of section 43 of the Structures Act;
- "In-Committee" means any Council or Committee meeting at which the public, media and other officials of the municipality are excluded;
- "Integrated Development Plan" means a single, inclusive and strategic plan for the development of the municipality and applicable in terms of Chapter 5 of the Systems Act;
- "Mayor" means a Councillor elected as the mayor of the municipality in terms of section 48 of the Structures Act;
- "Meeting" means a meeting of the Council or any one of its Committees;
- "Municipality" means the Newcastle Local Municipality established in terms of section 155(6) of the Constitution, 1996, and established by and under sections 11 and 12 of the Structures Act, read with sections 3, 4 and 5 of the KwaZulu-Natal Determination of Types of Municipality Act, 2000 (Act No. 7 of 2000);
- "Municipal Asset" means any movable, immovable, corporeal, incorporeal, tangible and intangible property to which the municipality holds title;
- "Municipal Manager" means the person appointed Municipal Manager in terms of section 54A of the Systems Act and includes any person acting in that capacity;
- "Notice Of Motion" means the instrument by which Councillors may bring items on to the agenda of a council meeting in terms of section 23 of these Rules and Orders;

"Peace Officer" means any person declared as a Peace Officer in terms of the Criminal Procedure Act No. 51 of 1977;

"Point Of Order" means the pointing out of any deviation from or anything contrary to, the conduct and or any other irregularity in the proceedings of a meeting;

"Precincts" means the Council Chamber and all places of meeting, the areas to which the public are allowed access and all other venues where the meetings of the Council or a Committee of the Council are conducted;

"Public" includes the media and means any person residing within the Republic of South Africa:

"Proposal" means any proposal, with the exception of a motion, moved and seconded during a meeting;

"Quorum" means a majority of the number of councillors determined in terms of section 20 (MEC determination through section 12 notice) must be present at a meeting of the council when a vote is taken on any matter.

"Report" means any item appearing on the agenda, or inserted by the Chairperson, as the case may be, for consideration in the meeting and includes statutory reports. A report may be in writing or oral: provided that in the event of any oral reporting shall be reinforced by written documentation, as guided by the sensitivity, nature, urgency, privacy of such matter;

"Service Delivery Agreement" means an agreement between a municipality and an institution or person mentioned in section 76(b) of the Systems Act in terms of which a municipal service is provided by that institution or person, either for its own account or on behalf of the municipality;

"Secretariat" means the office of the Secretary of Council/Committee, led by the Secretary of Council as the Senior Manager accountable to the Chief Secretary thereof;

"Senior Manager" means the staff member appointed by the council as the Municipal Manager and all managers directly accountable to the Municipal Manager as approved on the official organizational structure of the municipality;

"Speaker" means the Chairperson of the Council elected in terms of section 36 of the Structures Act and includes any acting speaker when he or she is elected to perform the functions of the speaker;

"Statutes or Legislations or Common/Case law or Regulations or By-Laws" shall mean all laws applicable to the Municipality or local government within the jurisdiction of the Republic of South Africa;

"Structures Act" means the Local Government: Municipal Structures Act, 1998 (Act No. 117 of 1998) as amended;

"Systems Act" means the Local Government: Municipal Systems Act, 2000 (Act No. 32 of 2000) as amended;

"Table" means to submit a report or any official document to the council or a Committee of Council for consideration at a meeting of the Council or a Committee of Council of which notice has been given in terms of these Rules and Orders;

"Urgent matters" means a matter will be deemed urgent when the omission to make a decision or resolution may, if unreasonably delayed, adversely prejudice the best interest of the municipality and / or its operations;

"Ward Committee" means a ward committee defined in section 73 (1) of the Local Government: Municipal Structures Act No. 117 of 1998.

APPLICATION AND INTERPRETATION OF RULES AND ORDERS

2. Application of these Rules and Orders

- (1.) The Rules of Order contained herein apply to all meetings of the municipal Council and any Committee of the municipal council as well as any other Committee of Council established within the municipality, unless the terms of reference for a specific structure explicitly excludes the application of the rules for such structure.
- (2.) These Rules and Orders governs the proceedings of the council and committees of the council which bind and must be complied with by:
 - (a) all Councilors;
 - (b) any member of the public while present in the precincts;
 - (c) any deputation addressing the Council or a Committee of The Council;
 - (d) any municipal official of the municipality; and
 - (e) Traditional Leaders participating in Council and its Committees in terms of section 81 of the Municipal Structures Act

3. Interpretation of these Rules and Orders

- (a) Any interpretation of these Rules and Orders must be made having due regard to the supremacy of the Constitution, National, Provincial and Municipal legislation, the rule of law and the rules of natural justice.
- (b) The ruling of the Speaker or Chairperson with regard to the interpretation of this these Rules and Orders at a meeting of the Council or Committee of the Council will, subject to sections 3(e) and 3(f), be final and binding.
- (c) The interpretation and the ruling of the Speaker or Chairperson on any of this these Rules and Orders must be recorded in the minutes of the Council or Committee meeting.
- (d) The Municipal Manager must keep a register of the rulings and legal opinions.
- (e) Any Councillor may request the Municipal Manager, in writing within five days from a ruling made in terms of section 3(b), to obtain clarity on the interpretation and ruling and to report to the council or committee of the council.
- (f) The Council or Committee of the Council may after consideration of the report in

terms of section 3(e) confirm, amend or substitute the ruling of the Speaker or Chairperson, subject to any rights which any third party may have accrued as a result of the ruling and all decisions effecting the rights of others must be in writing and reasons must be recorded of such decisions.

FREQUENCY, ADMISSION OF PUBLIC AND NOTICE OF MEETINGS

4. Council meetings

- (a) The Council must meet at least quarterly in line with the provisions of section 18(2) and 37 (c) of the Municipal Structures Act.
- (b) The Council shall determine the date and times of Committee meetings.
- (c) No meeting of sub-committees shall be held during a meeting of the council without the council's consent.
- (d) The Speaker must convene all meetings of the Council in accordance with Rule 4(a) and subject to Rule 6.

5. Admission of public

- (1.) In terms of Section 29 (a) of the Municipal Structures Act, the Municipal Manager of a municipality must give notice to the public, in a manner determined by the Municipal Council, of the time, date and venue of every:-
 - (a) ordinary and special meeting of the Council or a meeting of a committee of a council;
 - (b) ordinary or special meeting of the Council or a meeting of a Committee of a Council that was postponed; and
 - (c) urgent meeting of the Council or meeting of a Committee of a Council, except when time constraints make this impossible.
- (2.) All meetings of the Council and those of its committees must be open to the public, and the Council or Committee of the council may not exclude the public from a meeting, other than when the Council or Committee, due to the nature of the business being transacted or when the disclosure of any matter may be prejudicial to the interests of the municipality, deems it reasonable and justifiable to do so having due regard to the principles of an open and democratic society.
- (3.) The Council or a Committee of Council, may not for any reason whatsoever, exclude the public when considering, voting or noting any of the following matters:-
 - (a) a draft by-law in the Council;
 - (b) a budget tables in the Council;
 - (c) the municipality's integrated development plan, or any amendment of the plan

- or any amendment of the plan tabled in Council; the municipality's performance management system, or any amendment of the system, tabled in council;
- (d) the decision to enter into a service delivery agreement;
- (e) any reports on an award in terms of supply chain management policy;
- (f) the disposal or acquisition of municipal capital asset;
- (g) any other matter prescribed by legislation
- (4.) Members of the Council together with members of the public attending any council or committee meetings must accord the meeting the dignity it deserves by dressing appropriately as per Rule 41(d) and must not wear any attire which could be ascribed to a political party.

6. Notice to attend an ordinary council meeting

- (1.) The Speaker must ensure that council meets at least quarterly, through a duly signed "Notice of Council Meeting", stating the date, place and time of the meeting and accompanied by or containing the agenda of the proposed meeting.
- (2.) Notice to attend a meeting in terms of Rule 6(1) must be given at least -
 - (a) five calendar days prior to an ordinary meeting; and
 - (b) two calendar days prior to a special meeting.
- (3.) The Speaker or Chairperson may designate an official to read the notice of the meeting.

7. Special meetings

- (1.) The Speaker must call a special meeting of the Council
 - (a) for the purpose of pertinent or urgent Council business; or
 - (b) or at the request of a majority of the Councillors of the municipality.
- (2.) A special meeting must be held in compliance with Rule 6(2)(b) and in terms of Rule 7(1)(b) no later than four days from the date of receipt of a request.
- (3.) A request for the calling of a special meeting, as contemplated in Rule 7(1)(b), must -
 - (a) be signed by the majority of the number of Councillors determined in terms of section 20 of the Municipal Structures Act;
 - (b) and be accompanied by -
 - (c) a duly signed notice of motion; and
 - (d) a written statement by the Councillor signing the notice of motion giving

- reasons as to why the intended business of the special meeting is urgent and cannot wait for an ordinary meeting of the Council.
- (e) If the speaker fails to convene a meeting in terms of this Rule, the Municipal Manager must convene such meeting and conduct an election of an Acting Speaker in terms of section 41 of the Structures Act.

8. Service of notices and agenda

- (1.) Notice to attend a meeting or any other official communication from the council, must be delivered to: -
 - (a) a physical address within the area of jurisdiction of the municipality; or
 - (b) an electronic method, which may include e-mail, fax, SMS, MS Teams and / or WhatsApp messaging.

Provided that contact details must be supplied by each Councillor to the municipal manager in writing within two days of a Councillor's election and, thereafter, whenever the Councillor wishes to change either address and at which address the Councillor will accept service and or receipt of any notice to attend a meeting and any other official communication from the council.

- (2.) All documentation relevant to any Council or Committee meeting, except special meetings convened in terms of Rule 7, must be given to all Councillors at least five calendar days prior to an ordinary Council or Committee meeting and two calendar days prior to a special Council or special Committee meeting.
- (3.) All Councillors must inform the Speaker and the Municipal Manager of any change in the contact details within three days of such change.
- (4.) Subject to Rule 5(1), notice to attend a meeting must be displayed on the public notice boards of the municipality.
- (5.) A written notice of Council and Committee meeting shall be signed by the Speaker or the Chairperson in consultation with the Municipal Manager or the Senior Manager.

9. Non-receipt of notice

- (a) A Councillor may request an investigation regarding the non-receipt of a notice to attend a meeting.
- (b) Non-receipt of a notice to attend a meeting will not affect the validity of any

meeting or proceedings of council or any of its committees.

CANCELLATION, ADJOURNMENT AND WALKOUT IN THE ABSENCE OF QUORUM.

10. Quorum

- (1.) Notwithstanding that there may be vacancies, a majority of the number of Councillors appointed to a committee of council must be present at a meeting of the committee before a vote may be taken on any matter.
- (2.) Subject to a quorum, the failure of any Councillor to vote will not invalidate the proceedings of the Committee meeting.

11. Cancellation/Postponement, Adjournment, and Walkout.

Cancellation or postponement

- (1.) No meeting may take place, if no quorum is present twenty minutes after the time at which a meeting was due to commence, unless it is unanimously agreed by the Councillors present to allow further time not exceeding a further ten minutes for a quorum, whereafter if no quorum is present, the meeting must be cancelled.
- (2.) When a meeting is cancelled or postponed, the meeting will be re-convened through a notice within seven days as a continuation meeting.
- (3.) No business shall be transacted at a continuation meeting except such as is specified in the notice of the meeting which was adjourned.

Adjournment

- (4.) If during discussion on an item at any meeting of council or any of its committees the attention of the speaker or chairperson is called to the number of Councillors present, he or she must:-
 - (a) count the Councillors present;
 - (b) if it is found that there is no quorum, the Speaker or Chairperson must adjourn the meeting and allow an interval of fifteen minutes for a quorum to become present;
 - (c) if a quorum becomes present after the adjournment, then the meeting must continue;
 - (d) if no quorum becomes present after the adjournment, then the chairperson or speaker must forthwith adjourn the meeting.
- (5.) When a meeting is adjourned as a result of no quorum, the meeting will be reconvened through a notice within seven days as a continuation meeting.

(6.) No business shall be transacted at a continuation meeting except such as is specified in the notice of the meeting which was adjourned.

Walkout

- (7.) If a Councillor or group of Councillors leave any meeting in protest, and the remainder of the Councillors constitute a quorum, the business of the meeting shall proceed.
- (8.) In an event of a walk out, Rule 14 on non-attendance and Rule 46 and 47 of sanctions will apply.

CHAPTER 5 ATTENDANCE

12. Attendance

- (1.) All Councillors must punctually attend and remain in attendance at each meeting of the Council and a Committee of which that Councillor is a member except when:-
 - (a) leave of absence is granted in terms of Rule 13;
 - (b) that Councillor is required to withdraw in terms of Rule 46(b); or
 - (c) that Councillor is absent with the permission of the Speaker or Chairperson.
- (2.) Each Councillor attending any meeting of the Council or a Committee of the Council must sign an attendance register provided for that purpose.
- (3.) The attendance register must be filed in the office of the Municipal Manager.
- (4.) Any Councillor who is entitled to leave of absence in terms of Rule 13 and no longer requires such leave, is entitled to attend, participate and vote in the meeting from which leave of absence was granted and sign the attendance register.

13. Leave of absence

- (1.) Leave of absence must not be granted by the Speaker in such a manner that more than the number required for a quorum will at any one time be absent.
- (2.) If a Councillor -
 - (a) is unable to attend a meeting of which notice had been given; or
 - (b) is unable to remain in attendance at a meeting; or
 - (c) will arrive after the stipulated commencement time of a meeting,
 - he or she will, before the starting time of the meeting, lodge with the Municipal Manager a written application for leave of absence from the whole or any part of the meeting concerned, which application must provide reasonable and bona fide reasons for the application and show good cause for the granting of the application.
- (3.) The Municipal Manager must as soon as possible inform the Speaker or Chairperson of the meeting concerned of any application for leave of absence received.
- (4.) The Speaker or Chairperson of the meeting concerned must as soon as possible

- consider an application for leave of absence and either grant or reject the application with reasons and immediately inform the Municipal Manager of the decision.
- (5.) The Municipal Manager must as soon as is reasonably possible, inform a Councillor who has applied for leave of absence of the Speaker's or Chairperson's decision.
- (6.) A Councillor will be deemed absent without leave from the meeting concerned where an application for leave of absence has not been granted and he or she
 - (a) failed to attend a meeting; or
 - (b) failed to remain in attendance at a meeting.
- (7.) Where a Councillor fails to remain in attendance at a meeting:-
 - (a) without being granted permission to do so; or
 - (b) without obtaining permission from the Speaker or Chairperson to leave prior to the close of the meeting,
 - (c) the time of leaving must be recorded in the minutes of the meeting and that Councillor will be deemed to have been absent without leave at that meeting.
- (8.) Where a Councillor arrives late at a meeting, without obtaining permission to do so, the time of arrival and the reasons for the late attendance must be recorded in the minutes of the meeting and the Councillor may attend the meeting and sign the attendance register in terms of Rule 12(2).
- (9.) Leave of absence for three or more consecutive Council or Committee meetings must be sanctioned by the Council or the relevant Committee.

14. Non-attendance

- (1.) (a) Subject to compliance with the procedure set out in Rule 13 and the provisions of item 4(2) of Schedule 7 of the Structures Act hereafter referred to as the Code of Conduct for Councillors, a Councilor who is absent without good cause from a meeting, of which notice has been given, will be liable to pay equivalent to one week's remuneration, which fine may be deducted from remuneration due to the Councilor concerned.
 - (b) A Councilor who is absent from three or more consecutive meetings of a municipal council, or from three or more consecutive meetings of a Committee, which that Councilor is required to attend in terms of item 4 of Schedule 7 Code of Conduct for Councillors, , must be removed from office as a Councilor in accordance with section 16(2)(e) of the Structures Act.

- (c) Proceedings for the imposition of a fine or the removal of a Councillor must be conducted in accordance with a uniform standing procedure which each municipal council must adopt.
- (2.) Where a Councillor has been absent without obtaining leave from a meeting:-
 - (a) the Rules Committee as contemplated in Rule 43 or the Speaker or Chairperson as the case may be, must invite the Councillor to provide a formal explanation setting out the reasons for the Councillor's absenteeism from the meeting
 - (b) the Speaker or Chairperson must consider the explanation and decide whether or not the Councillor was absent with good cause, providing appropriate reasons for the decision;
 - (c) the Councillor may appeal in writing to the Speaker's or Chairperson's decision within seven days of receipt of such decision.
 - (d) the Council or Committee, as the case may be, must:-
 - (i) allow the Councillor an opportunity to make representations, oral or written; and
 - (ii) consider the Councillor's appeal, together with any comments from the speaker or Chairperson of the meeting concerned;
 - (iii) make a finding as to whether the Councillor was absent with or without good cause.
- (3.) The Municipal Manager must keep a record of all incidents in respect of which Councillors have been found to be absent or deemed to be absent without leave and without good cause and must submit a written report to the speaker whenever a Councillor is absent from three or more consecutive meetings which that Councillor was required to attend.
- (4.) Where the speaker receives a report in terms of Rule 14(3), the Speaker must submit the report to Council and direct that the matter be investigated in accordance with Item 16 of the Code of Conduct.

CHAPTER 6 ADJOURNMENT

15. Adjourned meetings

Subject to Rule 11(3), a Council or Committee meeting may, by majority vote, be adjourned to another day or hour but no later than 7 calendar days after the original meeting.

16. Continuation meeting

- (1.) When a meeting is adjourned, notice of the continuation meeting must be served in terms of Rule 8.
- (2.) No business will be transacted at a continuation meeting except such as is specified in the notice of the meeting, which was adjourned.

PROCEEDINGS

17. Speaker and chairpersons of meetings

- (1.) At every meeting of the Council, the Speaker, or if he or she is absent, an Acting Speaker, will be the Chairperson and will perform the duties stipulated in terms of section 37 of the Structures Act and must ensure that each Councillor when taking office is given a copy of these Rules and Orders and the Code of Conduct.
- (2.) The Speaker of Council and Chairperson of committee meetings:-
 - (a) Must preside at every meeting of the Committee at which he or she is present;
 - (b) must maintain order during meetings;
 - (c) must ensure compliance with the Code of Conduct for Councillors;
 - (d) must ensure that meetings are conducted in accordance with these Rules and Orders;
 - (e) be entitled to vote in the first instance and in the case of an equality of votes in addition to his deliberative vote, will give a second or casting vote and
 - (f) In his absence, the Acting or Deputy Chairperson will have the same powers and rights of voting as those possessed by the chairperson.
- (3.) If the Speaker or Chairperson of the committee of Council is absent or not available to perform the functions of Speaker or Chairperson, or during a vacancy, the Council or Committee under the direction of the Municipal Manager or his/her nominee must elect another Councillor to act as Speaker or Chairperson as the case may be.
- (4.) At every meeting of a Committee, if a Chair or a Deputy Chair are both absent, Councillors present shall nominate the Chairperson of that particular meeting.
- (5.) No meeting of the Council or a Committee of the Council may commence or continue unless a Speaker or Chairperson presides at a meeting.
- (6.) The Municipal Manager, or if there is no Municipal Manager, a person appointed by the MEC, presides at the first meeting of a Council after a general election of Councillors until a Speaker is elected.
- (7.) Whenever the Chairperson at a meeting speaks, any person speaking or offering to speak and all other persons in the meeting must remain silent and seated so that the Chairperson may be heard without interruption.
- (8.) The chairperson, before tabling the new item, shall provide the summary of the resolution or recommendation in the previous item.

18. Minutes

- (1.) The proceedings of every council committee meeting must be accurately and electronically recorded and retained in accordance with the Archives and Record Service of South Africa Act. 43 of 1996.
- (2.) Except for the purpose of writing the official minutes of a meeting by the employee, nobody may, unless with the express prior approval of the Chairperson of a meeting had been obtained, make any recording, whether audio or visual or both audio and visual, of a meeting or any part thereof.
- (3.) Written minutes of the proceedings of each Council and Committee meeting must contain an accurate record of the resolutions adopted by committee at such meeting.
- (4.) The approved minutes of every meeting of a council or committee other than incommittee meetings must be available to the public.
- (5.) Where the Municipal Manager is of the opinion that any resolution or proceeding of a council or committee meeting may be in contravention of any law or by-law, he or she must advise the council or committee accordingly and full details of such opinion must be recorded in the minutes.
- (6.) The Municipal Manager or the Chairperson of a committee may extract and confirm correctness of a resolution or such decision of council or committee, as the case may be, to implement for the effective and efficiency of the Municipality.
- (7.) The Municipal Manager or Senior Manager: Corporate Services must disclose such extraction in the succeeding meeting to confirm minutes.
- (8.) Every member of the council shall be granted access to the approved minutes of every council or committee meeting.

19. Order of business

(1.) The order of business at every meeting of the council or its executive committee or committee of council, as may be applicable, is as follows:-

Council	Executive Committee	Portfolio Committee		
 Opening: Moment of reflection Notice of the meeting Granted leave of absence Official Notices Unopposed proposal by the Speaker Declaration of interest Deputations/presentations Confirmation of minutes from the previous meeting Execution of Resolutions Submission of reports from Council representatives from District/Local municipality Reports of the Executive Committee, under the sections: recommendations to the council, decisions under delegated authority and decisions of the Executive Committee Reports from MPAC Reports from MPAC Reports on ward committees/consolidated report on ward committees Input by the Traditional Leader Reports - In-Committee; Notice of Motion Questions of which Notice has been given; and Urgent reports - allowed only with the consensus of the chairperson. 	 Opening: Moment of reflection Notice of the meeting Granted leave of absence Official Notices Unopposed proposal by the Mayor Declaration of interest Deputations/Presentations Confirmation of minutes from previous minutes Execution of resolutions Reports from Portfolio Committees Report from Local Labour Forum Reports for noting Reports for consideration In-Committee reports Notice of motion Urgent reports allowed-only with the consensus of the chairperson and the Municipal Manager. 	 Opening: Moment of reflection Notice of the meeting Granted leave of absent Official Notices Unopposed proposal by the chair person Declaration of interest Deputation/Presentations Confirmation of minutes from previous minutes Execution of resolutions Reports on monthly activities Reports for consideration In-Committee reports Notice of Motion; and Urgent reports allowed only with the consensus of the chairperson. 		

(2.) Business limited by notice of council meeting

Subject to the provisions of Rule 19.1 and, with the exception of an urgent report of the Executive Committee, no business which is not specified in the notice of the meeting, shall be transacted at that meeting.

(3.) Agenda

(a) All meetings must be conducted in accordance with the order in which matters appear

- on the agenda and only matters which appear on the agenda may be debated.
- (b) The Speaker or Chairperson may, after considering a duly motivated request, change the order of matters appearing on the agenda.
- (c) Speaker or Chairperson may, after considering a duly motivated request, direct that a matter be moved between the confidential and open parts of the agenda.
- (d) The Speaker or Chairperson may, in his discretion, at any stage bring forward any business that is on the agenda including urgent matters.

20. Confirmation of minutes of previous meeting

- (1.) The minutes of every meeting must be confirmed at the next ordinary or special meeting of that council or committee and must be signed by the Speaker or Chairperson.
- (2.) No motion or discussion will be allowed upon the minutes of a previous meeting, other than relating to the accuracy of those minutes.
- (3.) Minutes of the proceedings of every meeting of the Council or a Committee shall be word processed or typed and printed, and shall if confirmed, be signed at the next ensuing ordinary or special meeting by the Chairperson. Minutes shall be bound and kept secure by the Senior Manager in the secretariat.
- (4.) At every meeting of a committee the unconfirmed minutes shall be taken as read, with a view to confirmation, provided that a copy of such minutes shall have been sent to each Councillor of the committee twenty-four hours previously.
- (5.) The minutes in relation to any item considered by the Council in-committee, shall be kept separately from other minutes of the Council, unless consideration of that item was finalised in open Council and such minutes shall be approved by the Council in-committee at its next meeting.

21. Deputations

- (1.) A deputation wishing to address the Council or a Committee of Council must submit a memorandum to the Municipal Manager in which is set out the representations it wishes to make.
- (2.) A request by a deputation to address the Council or a Committee of the Council must be approved by the Speaker or relevant Chairperson.
- (3.) The Municipal Manager must submit the memorandum to the Council or a Committee of the council, which may receive the deputation.
- (4.) Any matter requiring consideration arising from a deputation, will not be further considered by the Council or Committee until the deputation has withdrawn provided that questions of clarity may be permitted.
- (5.) A member of the public, other than a deputation, who wishes to speak at a Council or Committee meeting, must obtain the permission of the Speaker or Chairperson to do so, prior to the commencement of the meeting.

- (6.) When speaking at a Council or Committee meeting, a member of the public and a deputation must comply with any directions or orders given by the Speaker or Chairperson.
- (7.) If a member of the public or a deputation conducts himself/herself in a disorderly and unruly manner at any time, the Speaker or Chairperson must direct that that member remove himself or be removed by a Peace Officer from the precincts.
- (8.) Any member of the public or deputation who fails or refuses to comply with the speaker's or chairperson's directions in terms of Rule 21(f) and Rule 21(g) will be guilty of an offence and liable on conviction to a fine or imprisonment for a period not exceeding one month or both such fine and such imprisonment.

22. Reports

- (1.) Any report submitted to the Council or a Committee of the council must, with the exception of a report accepted by the Speaker or Chairperson as a matter of urgency, be provided to Councillors in terms of Rule 8.
- (2.) The Speaker or Chairperson must allow debate in accordance with Rule 34, 35, 36, 37, 38, 39 and 40 on any report submitted to the Council or a Committee of the council, at the meeting at which that report is submitted and if the debate is incomplete or does not take place for any reason whatsoever, then the debate in respect of that report must be held, at the next meeting.
- (3.) On resumption of a suspended debate, the Councillor who moved its suspension shall be entitled to speak first.
- (4.) No Councillor shall move or second more than one proposal for suspension of the same debate.
- (5.) A report by a head of department shall be submitted to the Municipal Manager as the head of administration who may in turn submit it to the committee.
- (6.) The Committee may refer a report back to administration through the Municipal Manager for amendment or any addition thereto and may, if he deems it necessary, comment or make a recommendation in respect of any report which he submits.
- (7.) A Municipal Manager, or his representative, at any Committee meeting shall be entitled to express the views of administration on any relevant matter under consideration.
- (8.) All reports submitted to Council and its committees must be in accordance with the following format:-
 - Purpose
 - Legislative framework
 - Background
 - Discussion/Deliberations
 - Conclusion
 - Legal implications
 - Financial Implications
 - Other implications
 - Recommendations

23. Motions

- (1.) No subject will be brought before Council or a Committee of Council by a Councillor except by way of notice of motion.
- (2.) A notice of motion must:-
 - (a) be in writing; and
 - (b) be signed by the Councillor submitting it and by another Councillor acting as seconder; and
 - (c) refer to one matter only.
- (3.) A notice of motion must, subject to Rule 7, be lodged with the Municipal Manager before 12h00 seven calendar days prior to the next meeting, failing which the notice will be considered at the next ensuing meeting.
- (4.) The Municipal Manager must:-
 - (a) date and number each notice of motion;
 - (b) enter each notice of motion lodged in a register, which must be open to inspection by any Councillor and the public; and must
 - (c) enter each notice of motion on the agenda in the order received.
- (5.) The Speaker or Chairperson must :-
 - (a) read out the number of every motion and the name of the mover and seconder;
 - (b) ascertain which motions are unopposed and these will be passed without debate; and
 - (c) call the movers of the opposed motions in the order they appear on the agenda.
- (6.) A Councillor submitting a motion must move such motion and will have the right of reply.
- (7.) A motion will lapse if the Councillor and seconder who submitted it is not present at the meeting when such motion is being debated.
- (8.) A Councillor will be allowed not more than three notices of motion on the same agenda.
- (9.) The Speaker or Chairperson must not reject a motion received by him or her in terms of these Rules and Orders.

24. Questions

- (1.) A Councillor may put a question requiring a written reply from any political or municipal office bearer of the municipality concerning any matter related to the effective performance of the municipality's functions and the exercise of its powers, provided that written notice of the question has been lodged with the Speaker or Chairperson and the Municipal Manager at least seven days prior to the Council or Committee meeting.
- (2.) The Municipal Manager must upon receipt of a question provide a copy to the relevant Manager and instruct him or her to consult with relevant departments if need be, and prepare a reply to the question and ensure that the Councilor receives a written reply at the Council or Committee meeting.

- (3.) At a meeting where a question would be asked, the Municipal Manager must ensure that the question and the draft answer thereto is included in the agenda and this question be answered by or on behalf of the Mayor.
- (4.) If after a question has been replied to, a Councillor is of the opinion that the reply is not clear and is ambiguous, he or she may, with the consent of the Speaker or Chairperson, request a follow-up question.
- (5.) The decision of the Chairperson as to whether a Councilor has asked a question in terms of Rule 24(a) or has spoken in terms of Rule 37 and/or as to whether the question is out of order or not clearly put and therefore rejected by him, is final and cannot be further discussed.
- (6.) All questions duly given notice of and all responses submitted shall be recorded in the minutes of the meeting.

25. Supply of information to a Councillor

- (1.) No Councillor may approach or communicate with any official of the municipal administration concerning the business of the municipality other than when exercising his rights or liberties as an ordinary member of the public.
- (2.) A Councillor may approach and communicate with the Municipal Manager or any head of department or any officer of the municipal administration specifically designated by the Municipal Manager or by the head of department concerned for this purpose, in order to obtain such information as he or her may reasonably require for the proper performance of his duties as a Councillor.
- (3.) The confidential information provided to a Councillor in terms of 25 (b) may not be made known by the Councillor.
- (4.) A Councillor or group of Councillors shall not have official dealings or discussions with outside persons or bodies in connection with any matters being dealt with or to be dealt with by the council or any committee of the council unless the Municipal Manager or other official nominated by him/her is present.
- (5.) A Councillor shall not inspect departmental records or premises except by arrangement with the Municipal Manager.
- (6.) Any Councillor who publishes or discloses or causes to be published or disclosed any document or record of the Council or the proceedings of any Committee of the council relating to any purchase or expropriation of land or other property by the Council, or any legal or arbitration proceedings in which the Council is concerned, or the agenda or minutes or document or records, or any part thereof, of the Council in Committee or of the executive Committee or another Committee of the council when in Committee, or any matter the publication or disclosure of which would or might be prejudicial to the interests of the Council, shall be guilty of an offence.
- (7.) The Speaker or Council may conduct an investigation in terms of the Code of Conduct for Councilors, upon a Councillor who is suspected of having breached Rules 25 (e).

26. General matters of an urgent nature

- (1.) General items of an urgent nature may be placed on an agenda by the Municipal Manager and any member of the Council with the prior consent of the Speaker or Chairperson, which consent will not be unreasonably withheld.
- (2.) The Municipal Manager may, in consultation with the Speaker, raise a matter which in his / her discretion is urgent, for decision by the Council. A matter will be deemed urgent when

- the omission to make a decision or resolution may, if unreasonably delayed, adversely prejudice the best interest of the municipality and / or its operations.
- (3.) Prior to adoption, Councillors must be afforded reasonable time to peruse and consider any report or official documents submitted to the council.

27. Interpretation

If a majority of Councillors present so resolve, an Interpreter may be used in meetings of the council and committees of council.

28. In-committee

- (1.) (a) Subject to Rule 5, the Council or a Committee of Council may, at any time, resolve to proceed In-committee.
 - (b) The public, media and other officials will be excluded from any in-committee meetings.
 - (c) The Municipal Manager, Secretariat team member, Interpreter or another official exempted from this Rule by the Speaker or Chairperson, will not be excluded from any in-committee meeting.
 - (d) All proceedings in-committee must be recorded in terms of Rule 18(a) and 18(b) and must be confidential.
 - (e) Unauthorised disclosure of any confidential matter must be dealt with in terms of the Code of Conduct.
 - (2.) The Council will be in-committee when discussing any of the following matters :-
 - (a) a trade secret or confidential commercial information of any supplier of the municipality or any person rendering a service to the municipality;
 - (b) personal and private information of any Councillor or an employee of the municipality;
 - (c) the intention of the municipality to purchase or acquire land or buildings;
 - (d) the price a municipality may offer for the purchase or acquisition of land or buildings;
 - (e) any report addressing legal proceedings that the municipality is involved in or contemplating instituting or defending;
 - (f) disciplinary proceedings or proposed disciplinary proceedings again against any employee;
 - (g) any matter that might not be disclosed in terms of legislation;
 - (h) consideration of the minutes of previous In Committee discussions.
 - (3.) A Councillor may, when an item in the agenda is put to order, other than a matter referred to in 28.2 above, and provided it is not a matter that is required in law to

be dealt with in open council, propose with motivation, that the matter be further dealt with in-committee. The ruling of the Speaker or the Chairperson in this regard will be final and no further discussion will be allowed.

This gazette is also available free online at www.gpwonline.co.za

VOTING

29. Decisions by voting

- (1.) A guorum must be present in order for a vote to be taken.
- (2.) All questions concerning the following matters must be determined by a decision taken by the Council with a supporting vote of a majority of the number of Councillors determined in accordance with the municipality's establishment notice:-
 - (a) the passing of by-laws;
 - (b) the approval of budgets;
 - (c) the imposition of rates and other taxes, levies and duties;
 - (d) the raising of loans;
 - (e) the rescission of a Council resolution within 6 months of the taking thereof; and
 - (f) any other matter prescribed by legislation.
- (3.) All other questions before the council must be decided by a majority of the votes cast by the Councillors present.
- (4.) If on any matter there is an equality of votes, the Speaker or Chairperson may exercise a casting vote in addition to a deliberative vote as a Councillor, provided that a Speaker or Chairperson will not exercise a casting vote during the election/removal of any office bearer of council and when Council considers matters listed in section 160 (2) of the Constitution.

30. Method of voting

- (1.) Voting will be by a show of hands unless the law prescribes otherwise, or the council or committee by resolution of a majority of the Councillors present resolves to proceed with a secret ballot.
- (2.) During the taking of a vote, no Councillor may leave the council chamber or committee
- (3.) The Municipal Manager or his nominee, will count the votes cast and will record the result of voting, but the Speaker or Chairperson will announce the result.

31. Dissenting votes and Abstention

- (1.) A Councillor may request that his dissenting vote be recorded as evidence of how he or she voted on the motion.
- (2.) A member may abstain from voting without leaving the chamber.

REVOCATION OF COUNCIL AND COMMITTEE RESOLUTIONS

32. Revocation of Council Resolutions

- (1.) Approval to revoke or alter a resolution of council may not be delegated to any person or Committee.
- (2.) Prior notice of an intention to move a motion for the revocation or alteration of a council resolution must be given.
- (3.) Any revocation or alteration of a council resolution must be made within a period of six months as provided for in Rule 29(2)(e).

33. Revocation of Committee Resolutions

- (1.) Approval to revoke or alter a resolution of a Committee of the Council may not be delegated to any person.
- (2.) Prior notice of an intention to move a motion for the revocation or alteration of a resolution of a Committee of the Council must be given.
- (3.) Any revocation or alteration of a resolution of a committee of the council must be approved by a majority of the number of the members of that committee.

DEBATE

34. Opportunity to speak

- (1.) A Councillor may only speak when so directed by the speaker or chairperson and if the name of the Councillor appears on the order paper.
- (2.) A Councillor may indicate a desire to speak by raising his or her hand and awaiting the direction of the Speaker or Chairperson, which direction must not be withheld.
- (3.) When speaking, Councillors and Officials shall stand and must direct their address to the Speaker or Chairperson.

35. Relevance

Every speaker must restrict him or herself strictly to the matter under consideration.

36. Length of speeches

Other than the delivery of the mayoral report or the presentation of the estimates of income and expenditure, no speech will exceed five minutes in length without the consent of the Speaker or Chairperson.

37. Councillors to speak only once

A Councillor may not speak more than once on any motion or proposal provided that the mover of the motion may speak to the motion, will have the right of reply and the reply will be confined to answering previous speakers and will not introduce any new matter into the debate.

38. Precedence of the Speaker or Chairperson

Whenever the Speaker or Chairperson rises during a debate, any Councillor then speaking or offering to speak must seat himself and the Councillor must be silent, so that the Speaker or Chairperson may be heard without interruption.

39. Points of order

- (1.) Any Councillor may raise a point of order at any time by standing to draw the attention of the Speaker or Chairperson. A Councillor raising a point of order must quote the broken rule and which he or she is raising the point of order on.
- (2.) Any member will only be allowed to raise one point of order and one point of personal explanation during the Council committee meeting. Only one point of order on the same matter will be allowed.
- (3.) The point of order takes precedence over everything else in the meeting and the Chairperson must grant immediate hearing to the Councillor raising the point of order and rule accordingly.
- (4.) The ruling of the Speaker or Chairperson on a point of order will be final and will not be open to discussion.

40. Explanation

Any Councillor may speak in explanation, provided that such explanation is confined to some material part of the discussion, which may have been misunderstood.

CONDUCT

41. General conduct

- (1.) The Speaker or the Chairperson of the meeting in the event of a meeting other than a council meeting shall:
 - (a) Maintain order during meetings;
 - (b) Ensure compliance with the Code of Conduct for Councillors during meetings;
 - (c) Ensure that meetings are conducted in accordance with the Council's Rules and Orders;
 - (d) Ensure that members conduct themselves in a dignified and orderly manner during meetings;
 - (e) Ensure that members of the public attending meetings are seated in areas designated for that purpose;
 - (f) Ensure that members of the public attending meetings conduct themselves in an orderly manner and obey any ruling made by the Speaker or Chairperson of the meeting:
 - (g) Ensure that any Councillor or member of the public refusing to comply with the ruling of the Speaker or Chairperson leaves the meeting;
 - (h) Ensure that Council conduct its business in the highest decorum and integrity that the occasion deserves;
 - (i) Ensure adherence to the Code of Conduct, the rule of law and the by-laws of the municipality;
 - (j) Ensure that all members do not use offensive or objectionable language;
 - (k) Ensure that members do not use a cellular phone during, bring a firearm or any dangerous weapon into, a meeting of Council or any of its Committees;
 - (I) Ensure that no one enters or leave the meeting venue when there is a speaker on the floor;
 - (m) Ensure that a person who enters or leaves the meeting during an interval, bows his or her head in the direction of the Speaker or Chairperson to show respect to the house and
 - (n) Ensure that a Councillor or person addressing a meeting stand when speaking.
- (2.) Councillors, Traditional Leaders, Media, Member of the Public and Municipal officials attending the Council or Committee meetings shall be dressed formally and or dress in traditional regalia.
- (3.) Subject to clause 41 (2) above, no Councillor shall be allowed to wear any clothing or accessories containing political paraphernalia to any meeting.
- (4.) The Speaker or the Chairperson of the committee may order any Councillor to leave the meeting if that Councillor is dressed in clothing or accessory containing political paraphernalia to any meeting contrary to Rule 41 (3).
- (5.) The Councillor ordered to leave the meeting in terms of Rule 41 (4) shall be marked absent from the said meeting.

42. Misconduct and disorderly conduct of a Councillor or persons other than Councillors

- (1.) The Speaker may order a Councillor to withdraw and apologise for any word, statement, opinion or gesture made by that Councillor.
- (2.) If a Councillor or Councillors behave improperly during a meeting of council or any of its committees, the Speaker must direct the Councillor or Councillors to conduct himself or themselves properly and, if speaking, to stop speaking and resume his seat or seats.
- (3.) In the event of persistent disregard of the directions of the Speaker, the Speaker must direct such Councillor or Councillors to retire from the meeting and remove himself or themselves from the place of meeting until the item under discussion has been finalised.
- (4.) In the event that any misconduct by a Councillor or Councillors prejudices the proceedings of the Council or Committee, the Speaker or Chairperson must adjourn the meeting and any such misconduct by a Councillor or Councillors must be dealt with in terms of these Rules and Orders and the Code of Conduct.
- (5.) Where a Councillor refuses to retire from a meeting or in the event of more than one Councillor having to be ejected from the meeting, and such Councillor/s refuse/s to leave the meeting, the Speaker or Chaiperson shall request an Authorized Official or Peace Officer to facilitate the removal of such Councillor/s from the Chamber. If this cannot be done orderly, the chairperson of a meeting may adjourn proceedings for a period not exceeding 15 minutes, in order for the relevant Councillors to retire or to be ejected from the venue of the meeting. If, at the resumption of proceedings, the Councillor/s have not left / been ejected, the meeting may be adjourned for another ten minutes to address the situation. The chairperson may rule that after the second adjournment the meeting will re-convene at another venue and any Councillor/s ordered to retire or so evicted or ordered to be evicted will be refused entry to the alternative venue. The Authorized official or Peace Officer of the council will ensure that such Councillors does not enter such an alternative venue.
- (6.) Any person, other than a Councillor, who misconducts himself or herself, behaves in an unseemly manner or interrupts the proceedings of the Council or any Committee at any meeting shall, if the Speaker or Chairperson so directs, be removed from the chamber or the venue where the meeting is being held. If the person refuses to leave, the Authorised Official or Peace Officer will be responsible to remove such person from the meeting. The chairperson may exclude such person from further admittance to the council chamber or the meeting venue for such period as it may be deemed fit.

COMMITTEES

43. Establishment of committees

- (1.) A Council may establish one or more Committees necessary for the effective and efficient performance of any of its functions or the exercise of any of its powers.
- (2.) Upon the appointment of any sub-committee of council, the council shall appoint its members, dissolve a committee at any time, determine the functions as well as terms of reference, appoint the Chairperson of such sub-committee and shall fix the membership of such a sub-committee.
- (3.) These Rules and Orders are applicable to all Committees of Council. No Committee of the Council may determine its own rules unless its terms of reference provides otherwise.

43.1 Executive Committee

- (1.) The Council may establish the Executive Committee, determine a number of Councillors not more than 20% of the Councillors or 10 Councillors, whichever is the least, are elected.
- (2.) Executive Committee is the principal Committee of council and it receives reports from section 80 committees of council and which must be forwarded with its recommendation to Council when it cannot dispose of the matter in terms of its delegated powers.
- (3.) A report submitted by the Executive Committee shall contain, the matters in respect of which the Executive Committee does not have delegated authority and on which recommendations have been made; and thereafter and the matters which have been delegated to the Executive Committee and which are submitted for noting only.

43.2 Municipal Public Accounts Committee (MPAC)

MPAC is established in terms of section 79 (A) of the Structures Act to hold the Executive and the administration of the municipality accountable for its implementation of policy and budget as well as the utilization of resources.

43.3 Rules and Ethics Committee

- (1.) The municipal council may by resolution of a majority of Councillors establish a special committee to be known as the rules committee to investigate and make findings on any alleged breaches of the Code of Conduct, including sanctions for non-attendance at meetings and to make recommendations regarding any other matter concerning these rules and orders.
- (2.) The rules committee will consist of the Speaker, the Whip of Council and one representative of each political party represented on the Council, such representative to be nominated from time to time by each political party.

43.4 Audit Committee

The Performance and Risk Audit Committee fulfills its responsibilities in terms of section 166 of the MFMA. The Audit Committee charter is approved annually by Council. The audit committee chairperson reports to Council quarterly.

43.5 Whips Committee

- (1.) The Whips Committee is a committee established in terms of Section 79 of the Municipal Structures Act. It consists of the Speaker (Chairperson), the Whip of Council, and one whip of each political party. In the event that the Speaker is not available for a meeting of this committee, the Whip of Council can chair that specific meeting.
- (2.) The objective of the Whips Committee is to ensure orderly meetings, arrange the order of procedure and naming speakers in meetings of Council and to support the Speaker in this regard.

DISCLOSURE OF INTEREST

44. Declaration of personal and pecuniary interest

- (1.) A Councillor or Traditional Leader or Official must disclose to the municipal council, or to any committee, any direct or indirect personal or private business interest that that Councillor, or Traditional Leader or Official or any spouse, partner or business associate of that Councillor or Traditional Leader or Official may have in any matter before the council or committee.
- (2.) The Councillor or Traditional Leader or Official making a declaration must withdraw from the proceedings of the council or committee unless the council or committee decides that the Councillor's direct or indirect interest in that matter is trivial or irrelevant.
- (3.) A Councillor who, or whose spouse, partner, business associate or close family member, acquired or stands to acquire any direct benefit from a contract concluded with the municipality, must disclose full particulars of the benefit of which the Councillor is aware at the first meeting of the council at which it is possible for the Councillor to make disclosure.
- (4.) The disclosure of interests in terms of Rule 44(1) and benefit in terms of Rule 44(3) does not apply to an interest or benefit which a Councillor, or a spouse, partner, business associate or close family member, has or acquires in common with other residents of the municipality.
- (5.) When elected or appointed, a Councillor must within 60 days or as soon as possible thereafter declare in writing to the Municipal Manager the financial interests referred to in item 7 of the Code of Conduct for Councillors.

BREACH AND SANCTIONS

45. Breach

Any Councillor who fails or refuses to obey these Rules and Orders, or any resolution of council, may be guilty of a breach of the Code of Conduct.

46. Sanction

Where it is alleged that a Councillor has breached these Rules and Orders, the Council must, in terms of Item 15 of the Code of Conduct, investigate the alleged breach and may impose a sanction in keeping with the Uniform Standing procedure.

GENERAL PROVISIONS

47. Suspension of a rule or order

In instances of urgency or where a Council considers that adherence to a section would be unreasonable and would prejudice the operation of a meeting of the Council, then the Council may with the approval of the majority of the number of Councillors of the municipality and for the duration of that meeting, temporarily relax the provisions of a section, provided that:-

- (a) such relaxation must not be in contravention of any national or provincial legislation or any by-law of the municipality;
- (b) no section may be relaxed when the removal of any political office bearer is before the council.
- (c) the suspension or relaxation of the section relates to an item on the agenda for the meeting of the Council or Committee of the council; and
- (d) Rule 23 must not be suspended; and
- (e) the reasons for the suspension of the section are recorded in the minutes of the meeting.

48. Use of Council Chamber

- (1.) The Council Chamber use be limited to council business.
- (2.) The equipment used to support the Council meetings be limited to council business.

49. Adoption as by-law

These Rules and Orders be adopted as a by-law of the Newcastle Municipality.

50. Repeal of existing Rules and Orders

The Council's existing Rules and Orders are hereby repealed on the council adoption of these Rules.

51. Short title and commencement

These Rules and Orders will be called the Newcastle Municipal Standing Rules and Orders of Council and its Committees, 2022.

MUNICIPAL NOTICE 199 OF 2022

NEWCASTLE MUNICIPALITY ASSESSMENT OF GENERAL RATES FOR THE FINANCIAL YEAR 2022/2023.

NOTICE NO. CS 18/2022

Notice is hereby given in terms of section 14 of the Local Government Municipal Property Rates Act No. 2004, that rates are payable on rateable property within the areas of jurisdiction of the Newcastle Municipality, by a resolution passed by Council with a supporting vote of a majority of its members on 30 May 2022, for the financial year 2022/2023, have been assessed as set out hereunder.

1. In terms of the Municipal Property Rates Act, No. 6 of 2004, the general rate for the financial year is levied as follows:

	Category & Impermissible	Tariff
(a)	(i) Residential property (Impermissible - R 85 000)	1.372 Cents in the Rand
	(ii) Business and commercial	3.428 Cents in the Rand
	(iii) Industrial property	3.428 Cents in the Rand
	(iv) Agricultural property	0.305 Cents in the Rand
	(v) Public service infrastructure	0.305 Cents in the Rand
	(vi) Mining property	3.428 Cents in the Rand
	(vii) Properties owned by public benefit organisations and used for Specified public benefit activities	0.305 Cents in the Rand
	(viii) Public Service Purposes	0.342 Cents in the Rand
	(ix) Vacant Land	4.115 Cents in the Rand
	(x) Places of public worship	Exempt
(b)	Rebates granted in terms of the Rates Policy:	
	Pensioners	25%
	B&B Accommodation	10%
	Properties effected by disaster	50%
	Commercial Industrial Development with market value of at least R 50 million	As per policy
(c)	Indigent accountholders are subsidised	100%
(d)	Properties owned by public benefit organisations and used for specified public benefit activities; who qualify in terms of the policy are exempt from rates	

2. Date of Payment

All rates are payable in twelve equal monthly instalments on or before the fourteenth day following the statement date. Any portion of rates remaining unpaid after due dates aforesaid shall be subject to interest as laid down in the Credit Control, Debt Collection and Customer Care Policy as well as well as in the approved Tariff of Charges. Rates will be charged against any State-owned property as an annual amount.

3. Pensioners

On written request annually a reduction of 25% on property rates will be granted to pensioners who own and occupy that property and can prove to the satisfaction of the Strategic Executive Director: Budget and Treasury Office (CFO) that they comply with the following requirements:

- 3.1 Be at least sixty years of age;
- 3.2 Be the sole owner of the property or own the property jointly with his/her spouse;
- 3.3 Make application annually on the prescribed form and within the prescribed time.

4. Bed and Breakfast Establishments

A Bed and Breakfast Establishment means an establishment, which is primarily a dwelling, and makes excess rooms available to transient guests. On written request annually a reduction of 10% on property rates will be granted to registered Bed & Breakfast Establishments who can prove to the satisfaction of the Strategic Executive Director: Budget and Treasury Office (CFO) that they comply with the following requirements:

- 4.1 The applicant must provide details of the establishment in respect of the total size of developed property, total number of rooms, and facilities available to guests. This will be required to be certified by the member association;
- 4.2 Make application annually on the prescribed form and within the prescribed form and within the prescribed time period;
- 4.3 The applicant must attach a copy of their current Certificate of Membership of the Local Tourism Authority.

5. Commercial / Industrial Development

5.1 This benefit is meant for new businesses/commercial developments who will be investing in the Newcastle area and where the property has/will have value of at least R 50 million at the start of business, in the establishment of newly improved sites.

From years 0-4 = 40% rebate From years 5-6 = 25% rebate From years 7-8 = 10% rebate From year 9 onwards = 0% rebate

- 5.2 An annual application must be made by 31 May preceding the start of each new financial year for which relief is sought;
- 5.3 The applicant must attach to their annual application, a copy of their current Business Licence as well as a set of the company's audited financial statements.

6. Indigent

Owners who qualify for indigent support in terms of the Credit Control, Debt Collection and Customer Care Policy will receive a subsidy of 100% on property rates.

7. Public Benefit / Non-Profit Organisations

Public Benefit and Non-Profit Organisation who qualify in terms of the Rates Policy are exempt from rates.

8. Website

This notice is also available on the Newcastle Municipality's website: www.newcastle.gov.za
A detailed copy of the resolution on the levying of rates on property is open for inspection at the Civic Centre, all Municipal Satellite Offices and Libraries for a period of thirty days from date of publication thereof.

Z W MCINEKA

ACTING MUNICIPAL MANAGER

NEWCASTLE MUNICIPALITY

NEWCASTLE MUNICIPALITY AMENDMENT OF TARIFF OF CHARGES

NOTICE NO. CS 19/2022

Notice is hereby given in accordance with section 75A(3)(a) and (b) of the Local Government: Systems Act 32 of 2000, as amended, that the Newcastle Municipal Council at a meeting held on 30 May 2022, resolved to amend the tariff of charges.

Please note that:

- 1. The increased tariffs shall come into operation on 1 July 2022 for all services except for water and electricity consumptions which will be levied on the new tariff with effect from the August 2022 accounts.
- 2. A copy of the existing tariff of charges, the proposed new tariffs and a copy of the resolution are open for inspection during office hours at the Civic Centre, Newcastle, in terms of the annual budget process.
- 3. Major tariff increases for the 2022/2023 Financial Year are as follows:

Water and Sanitation 6% Refuse Removal 6% Property Rates 6%

Electricity 7.47% - subject to NERSA approval.

4. This notice is also available on the Newcastle Municipality's website: www.newcastle.gov.za

Z W MCINEKA

ACTING MUNICIPAL MANAGER
NEWCASTLE MUNICIPALITY

NEWCASTLE MUNICIPALITY



PROPERTY RATES BY-LAWS

The Newcastle Municipality, hereby, in terms of section 6 of the Local Government: Municipal Property Rates Act, 2004, adopted the Municipality's Property Rates By-law set out hereunder.

NEWCASTLE MUNICIPALITY MUNICIPALITY PROPERTY RATES BY-LAWS

PREAMBLE

WHEREAS section 229(1) of the Constitution requires a municipality to impose rates on property and surcharges on fees for the services provided by or on behalf of the municipality.

AND WHEREAS section 13 of the Municipal systems Act read with section 162 of the constitution require a municipality to promulgate municipal by-laws by publishing them in the gazette of the relevant province.

AND WHEREAS section 6 of the Local Government: Municipal Property Rates Act, 2004 requires a municipality to adopt by-laws to give effect to the implementation of its property rates policy; the by-laws may differentiate between the different categories of properties and different categories of owners of properties liable for the payment of rates;

NOW THEREFORE BE IT ENACTED by the Council of the Newcastle Municipality, as follows:

1. DEFINITIONS

In this by-law, any word or expression to which a meaning has been assigned in the Local Government: Municipal Property Rates Act, 2004 (Act No. 6 of 2004), shall bear the same meaning unless the context indicates otherwise.

'Municipality' means the Newcastle Municipality.

'Municipal Property Rates Act' means the Local Government: Municipal Property Rates Act, 2004 (Act No. 6 of 2004)

'Rates Policy' means the Newcastle Municipality's property rates policy adopted by the Council in terms of section 3(1) of the Local Government: Municipal Property Rates Act, 2004.

2. OBJECTS

The object of this by-law is to give effect to the implementation of the Municipality Rates Policy as contemplated in section 6 of the Municipal Property Rates Act.

Rate Bylaw 2022/2023

3. THE RATES POLICY

The municipality prepared and adopted a Rates Policy as contemplated in terms of the provisions of section 3(1) of the Municipal Property Rates Act. The Rates Policy outlines the municipality's rating practices; therefore, it is not necessary for this By-law to restate and repeat same.

The Rates Policy is hereby incorporated by reference in this By-law. All amendments to the Rates Policy as the Council may approve from time to time, shall be deemed to be likewise incorporated.

The Municipality does not levy rates other than in terms of its Rates Policy and the annually promulgated resolution levying rates which reflects the cent amount in the Rand rate for each category of rateable property.

The Rates Policy is available at the

Municipal Offices, 37 Murchison Street, Newcastle, the Madadeni, Osizweni, Ngagane and Charlestown offices and all libraries within the area of jurisdiction of the Newcastle Municipality, available also on the Municipality's website: www.newcastle.gov.za.

4. CATEGORIES OF RATEABLE PROPERTIES

The Rates Policy provides for categories of rateable properties determined in terms of section 8 of the Act.

5. CATEGORIES OF PROPERTIES AND CATEGORIES OF OWNERS OF PROPERTIES

The Rates Policy provides for categories of properties and categories of owners of properties for the purposes of granting relief measures (exemptions, reductions, and rebates) in terms of section 15 of the Act.

6. ENFORCEMENT OF THE RATES POLICY

The Municipality's Rates Policy is enforced through the municipality's Credit Control and Debt Collection Policy and any further enforcement mechanisms stipulated in the Act and the Municipality's Rates Policy.

Rate Bylaw 2022/2023

7. SHORT TITLE AND COMMENCEMENT

This By-law is called the Newcastle Municipal Property Rates By-law and takes effect on the date on which it is published in the *Provincial Gazette*.

Rate Bylaw 2022/2023

MUNICIPAL NOTICE 200 OF 2022



UMVOTI MUNICIPALITY RESOLUTION LEVYING PROPERTY RATES FOR THE FINANCIAL YEAR 1 JULY 2022 TO 30 JUNE 2023

Notice is hereby given in terms of Section 14(1) of the Local Government Municipal Property Rates Act, of 2004 hereinafter that at its meeting of 30th May 2022, the Council resolved by way of council resolution number UMS 117(6), to levy the rates on properties reflected in the schedule below with effect from 1 July 2023.

Category of Property	Rate Ratio	Cent amount in the Rand rate determined for the relevant property category
Residential	1.00	0.0163
Business and Commercial	1.56	0.0254
Industrial	1.00	0.0163
Agricultural	0.25	0.0041
Specialized non market property	1.00	0.0163
Vacant Land	1.48	0.0242
Public Service Purposes	1.56	0.0254

EXEMPTIONS, REDUCTIONS AND REBATES

Residential Properties: For all residential properties, the municipality will not levy a rate on the first R 15 000 of the property's market value. The R 15 000 is inclusive of the R 15 000 statutory impermissible rate as per section 17(1)(h) of the Municipal Property Rates Act. A further reduction of R 61 000 as per council resolution has been granted

Rebates in respect of a category of owners of property are as follows:

Indigent owners as per the Indigent Policy

Child headed households as per the Indigent Policy

Owners who are dependent on Pension or Social Grants for their livelihood as per Indigent Policy

Agricultural property owners are granted a rebate of 20 % and a further additional rebate of 30 $\!\%$

Exemptions in respect of a category of owners of property are as follows:

Public Service infrastructure a rebate of 100%
Public benefit Organization a rebate of 100%
Municipal Properties a rebate of 100%
National Monuments a rebate of 100%
Communal Properties a rebate of 100%
Communal Property Association a rebate of 100%
Protected Areas a rebate of 100%
Place of Worship a rebate of 100%

Full details of the Council resolution and rebates, reductions and exemptions specific to each category of owners of properties or owners of a specific category of properties as determined through criteria in the municipality's rates policy are available for inspections on the municipality's offices, website www.umvoti.gov.za and public libraries within the municipality's jurisdiction.

Notice: 4786

MR EV MDLALOSE ACTING MUNICIPAL MANAGER 41 KING DINIZULU/ BELL STREET GREYTOWN 3250

TEL NO: 033 41 39 100

Provincial Notices • Provinsiale Kennisgewings

PROVINCIAL NOTICE 270 OF 2022



GAZETTE

LGKZNG13-2022-JUN

REGION: ALL

Application Number: APP0137719 1)

Applicant: BE NGCOBO ID NO. 7510245445086 3)

Association: KWAMNYANDU TAXI OWNERS ASSOCIATION

Existing Licence Holder: MR MPANZA 5) ID NO. 7511265856087

Type of application: NORMAL TRANSFER 7)

Vehicle Type: MINIBUS Region: NINGIZMU 2

11)

Gazette Number: LGKZNG13-2022-JUN

4) Applicant Address HOUSE NO 12 ALDEN RAOD BI UFF

2)

Existing Licence Holder Address: BB 84 UMLAZI 6)

PO UMLAZI UMLAZI

8) Operating Licence Number: LGKZN1203001752

1 X 13 (SEATED) + 0 (STANDING) 10)

12.1 2206QB21004R00049767 - UMLAZI SECTION Z TO DURBAN METRO

FROM Z RANK JOIN ROAD 2403 TO PHASE 4.5.6.7.8, LEFT INTO ROAD 2456 INTO ROAD 2474 AND RETURN ALONG ROAD 2456, RIGHT INTO ROAD 2403, RIGHT INTO 107159, RIGHT INTO SOUTH SPINAL ROAD, TURN INTO (MR60), UMBUMBULU ROAD TO Y SECTION PHILANI AREA AND RETURN, TURN LEFT INTO MR60, RIGHT INTO ROAD 2103 U SECTION, TURN LEFT INTO ROAD 2108, RIGHT INTO MAYIBUYE DRIVE, TURN LEFT INTO GUM TREE CRESCENT, JOIN MAYIBUYE DRIVE AND PROCEED AS PER ROUTES.

12.2 2206QB21004R00049768 - UMLAZI SECTION Z TO DURBAN METRO

> FROM Z RANK JOIN MKHIWANE STREET, LEFT INTO MAYIBUYE DRIVE, TURN RIGHT INTO ROAD1603, TURN RIGHT INTO UMDLEBE ROAD, RIGHT INTO BANANA ROAD, LEFT JOIN UMDLEBE ROAD, RIGHT INTO ROAD 1603 INTO ROAD 1703, 1702, UNIT 17, TURN RIGHT, JOIN MANGOSUTHU HIGHWAY AND PROCEED AS PER ROUTE 5.

2206QB21004R00049765 - UMLAZI SECTION Z TO DURBAN METRO 12.3

2200B21004F00049765 - UNLAZI SECTION 2 TO DURBAN METRO FROM 2 RANK, JOIN SPINAL ROAD, TURN RIGHT INTO SIMELNANE ROAD, TURN RIGHT INTO DINIZULU GROVE, TURN RIGHT INTO BHUBESI PLACE AA TURN RIGHT INTO NGWENYA GROVE, TURN RIGHT INTO BOYI SIMELANE AVENUE, LEFT INTO MUGABE ROAD, LEFT INTO SOUTH SPINAL ROAD AND

12.4 2206QB21004R00049766 - UMLAZI SECTION Z TO DURBAN METRO

FROM Z RANK, JOIN SOUTH SPINAL ROAD, TURN RIGHT INTO CHICAGO CRESCENT AA AND RETURN RIGHT INTO SOUTH SPINAL ROAD TO CC SECTION, SOUTH SPINAL ROAD, TURN INTO BHAMBATHA STREET, TURN INTO SHAKA CIRCLE (BB). TURN RIGHT INTO BHAMBATHA STREET, TURN LEFT INTO JEOGE LN, TURN RIGHT INTO MAYANDU ROAD, TURN LEFT INTO JEOGE LN, TURN RIGHT INTO MAYANDU ROAD, TURN RIGHT INTO MAYANDU ROAD, TURN RIGHT INTO MANDI ROAD, TURN RIGHT RIGHT ROAD ROAD, TURN RIGHT RIGHT ROAD ROAD, TURN RIGHT RIGHT RIGHT ROAD ROAD, TURN RIGHT RIGHT ROAD, TURN RIGHT RIGH PER ROUTE 5

2206QB21004R00049769 - UMLAZI SECTION Z TO DURBAN METRO

5.1. FROM Z RANK, JOIN SOUTH SPINAL ROAD, LEFT INTO ROAD 2631 INTO KING SENZANGAKHONA CLOSE AND RETURN RIGHT INTO SOUTH SPINAL GOAD, TURN RIGHT INTO ROAD 2403, INTO MAYIBUYE STREET, TURN LEFT INTO PHAMBILI ROAD, P SECTION, TURN RIGHT INTO MAYIBUYE DRIVE, TURN LEFT INTO PHAMBILI ROAD, P SECTION, TURN RIGHT INTO MAYIBUYE DRIVE, TURN LEFT INTO ROAD 421 AND JOIN MANGOSUTHU HIGHWAY, V ROBOT, PASS EZIMBUZINI, PASS MSHIYENI HOSPITAL, PASS REUNION, JOIN MO, JOIN MAY FREEWAY TO DURBAN INTO WEST STREET TO POINT ROAD, TURN LEFT INTO FIELD STREET, TURN LEFT INTO PINE STREET, ALONG KINGSGATE TO MARKET, TO RANK101/50 AND RETURN ALONG THE SAME ROUTE IN REVERSE.

5.2. FROM Z RANK JOIN MKHIWANE STREET, LEFT INTOMAYIBUYE DRIVE, TURN RIGHT INTO ROAD1603, INTOEPHRAIM MDALA INTO MAPHUMULO ROAD, RIGHT INTOMANGOSUTHU HIGHWAY TO SOUTH COAST ROAD PASS WEMA, MOBENI, CLAIRWOOD, LEFT INTO EDWIN SWALES VCDRIVE RIGHT INTO SARNIA ROAD, INTO UMBILO ROAD, RIGHTINTO BEREA ROAD, LEFT INTO WARWICK AVENUE, RIGHT INTO ALICE STREET, RIGHT INTO MARKET ROAD AND PROCEED TO MARKET RANK 101/50, AND RETURN.

5.3. FROM MANGOSUTHU HIGHWAY, RIGHT INTO ROAD NO.12 AND PROCEED TURNING LEFT INTO EZIMBUZINI TAXI RANK OR PROCEED JOINING OLD SOUTH COAST ROAD, RIGHT INTO SOUTH COAST ROAD, PROCEED TO JOIN M4 INKOSI ALBERTLUTHULI FREEWAY AND PROCEED TO RANK10.1/50.

5.4. FROM MANGOSUTHU HIGHWAY TURN LEFT INTO OFF RAMP "TO MSHIYENI HOSPITAL AND TURNING LEFT INTO AN ONRAMP TO MANGOSUTHU HIGHWAY INTO SOUTH COAST ROAD AND PROCEED TO THE M4 (INKOSI ALBERT LUTHULI FREWAY). LEFT INTO MOORE ROAD OFF RAMP INTO WARWICK AVENUE, RIGHT INTO ALICE STREET, RIGHT INTO MARKET ROAD AND PROCEED TO RANK101/50 ON MARKET ROAD.

5.5. FROM M4 RIGHT INTO WEST STREET INTO POINT ROAD, RIGHT "INTO BAY TERRACE, RIGHT INTO STANGER STREET, LEFT INTO ORDNANCE ROAD, INTO LEOPARD STREET, INTO WARWICK AVENUE, RIGHT INTO ALICE STREET, RIGHT INTO MARKET ROAD AND PROCEED TO RANK01/50 ON MARKET ROAD AND RETURN SUBSTANTIALLY ALONG THE SAME ROUTE IN REVERSE.

5.6. FROM M4 LEFT INTO MOORE ROAD OFF RAMP INTO WARWICK "AVENUE, RIGHT INTO ALICE STREET, RIGHT INTO GREYSTREET, RIGHT INTO QUEEN STREET AND PROCEED TO RANK ON QUEEN OUTSIDE THE CATHEDRAL, RANK 101 AND RETURN SUBSTANTIALLY ALONG THE SAME ROUTE IN REVERSE.



21004R2206PE00049726 - NQETHO TO WATERFALL

GAZETTE

LGKZNG13-2022-JUN REGION: ALL

1)	Application Number: APP0137980	2)	Gazette Number: LGKZNG13-2022-JUN	
3)	Applicant: MW MNGWENGWE ID NO. 7507245329088 Association: NQETHO TAXI OWNERS ASSOCIATION	4)	Applicant Address: NO 020308 BHEKISISA RD KWA-NGCOLOSI 3650	
5)	Existing Licence Holder: MSN NDLELA ID NO. 4311030365081	6)	Existing Licence Holder Address: P.O. BOX959 HILLCREST 3650	
7)	Type of application: DECEASED TRANSFER	8)	Operating Licence Number: LGKZN1503002421	
9)	Vehicle Type: MINIBUS	10)	1 X 15 (SEATED) + 0 (STANDING)	
11)	Region: DURBAN WEST			
12.1	2206RK2206RK00052162 - TWIN TO PINETOWN.			
	FROM TWIN ROAD BECOMING FISCHER ROAD, THEN TURN RIGHT TO INANDA ROAD TOWARDS HILLCREST TAXI RANK AND DROP, TURN LEFT TO \$100 DLD MAIN ROAD, LEFT INTO M13 PASS EMBERTON, GILLITS, MAYTIME, KLOOF, LEFT INTO OLD MAIN ROAD, TURN RIGHT TO ANDERSON ROAD TAXI RANK PINETOWN AND RETURN ALONG THE SAME ROUTE IN REVERSE.			
12.2	2206RK2206RK00052163 - KWANGCOLOSI TO DURBAN			
	FROM NGWELE ROAD TAXI RANK BECOMING FISHER ROAD, THEN TURN RIGHT TO INANDA ROAD TOWARDS HILLCREST TAXI RANK AND DROP, TURN LEFT TO R103 OLD MAIN ROAD, LEFT INTO M13, LEFT INTO N3, LEFT INTO SPINE ROAD, DROP OFF ONLY AT CALTEX GARAGE OPPOSITE PAVILLION SHOPPING CENTRE, BACK INTO N3, LEFT INTO BEREA ROAD NORTH, INTO OLD DUTCH ROAD DROP AND PICK UP, AND RETURN ALONG THE SAME ROUTE IN RESERVE.			
	CONDITION/RESTRICTION:-RANK PERMITS FOR THE ABOVE ROUTE TO BE SUBMITTED BY EACH MEMBER.			
12.3	2206RK2206RK00052164 - KWANGCOLOSI/NQETHO TO DURBAN.			
	FROM NGWELE ROAD TAXI RANK BECOMING FISCHER ROAD, THEN TURN RIGHT TO INANDA ROAD TOWARDS HILLCREST TAXI RANK AND DROP, TURN LEFT TO R103 OLD MAIN LEFT INTO M13,LEFT INTO N3, LEFT INTO SPINE ROAD, DROP OFF ONLY AT CALTEX GARAGE OPPOSITE PAVILLION SHOPPING CENTRE, BACK INTO N3, LEFT INTO BEREA ROAD NORTH, INTO OLD DUTCH ROAD, DROP AND PICK UP, AND RETURN ALONG THE SAME ROUTE IN RESERVE.			
	CONDITION/RESTRICTION:-RANK PERMITS FOR THE ABOVE ROUTE TO BE	SUBMITT	FED BY EACH MEMBER.	
12.4	21004R2206RK00049725 - KWANGCOLISI/NQETHO TO PINETOWN			
	FROM NGWELE ROAD BECOMING FISCHER ROAD, THEN TURN RIGHT TO IN R103 OLD MAIN ROAD, LEFT INTO M13 PASS EMBERTON, GILLITTS, MAYTIM TAXI RANK PINETOWN AND RETURN ALONG THE SAME ROUTE IN REVRSE.			
12.5	2206NE22068T10052784 - HILLCREST TO PIETERMARITZBURG			
	FROM HILLCREST TAXI RANK TURN TO N3 R103 TO LEFT MPUMALANGA RO. CATORIDGE TURN TO N3 TO PIETERMARITZBURG AND RETURN.	AD THE	N TURN RIGHT INCHANGA ROAD TO JOIN OLD MAIN REDMOR	

FROM NGWELE ROAD BECOMING FISHER ROAD, TURN RIGHT INTO BRAKENHILL ROAD PICK AND DROP, TURN RIGHT AGAIN INTO INANDA ROAD TO WATERFALL TAXI RANK ON INANDA ROAD, DROP AND PICK UP, AND RETURN ALONG THE SAME ROUTE IN REVERSE.



REGION: ALL

LGKZNG13-2022-JUN

1) Application Number: APP0139157

Applicant: ET MAHESSE ID NO. 7711145544081 Association: NOT AVAILABLE

Existing Licence Holder: NOT APPLICABLE ID NO. NOT APPLICABLE 5)

Type of application: NEW OPERATING LICENCE 7)

3)

11) Region: KING CETSHWAYO

Gazette Number: LGKZNG13-2022-JUN 2) 4)

Applicant Address: 10 KWA-NDAYA RESERVE ESIKHAWINI 3887

Existing Licence Holder Address: NOT APPLICABLE 6)

Operating Licence Number: NOTAVAILABLE

KZPRERC2870383 - SCHOLARS AND THEIR PERSONAL EFFECTS:

10 KWA-NDAYA RESERVE TO MZINGWENYA PRIMARY SCHOOL
THE VEHICLE START FROM HOME AT HOUSE10 KWA-NDAYA RESERVE WITH2 LEARNERS, PROCEED STRAIGHT AND THEN TURN LEFT ON P537,
PROCEED STRAIGHT, TURN LEFT ON UNNAMED ROAD AND PICK UP1 LEARNER AT MADELA RESIDENCE, PROCEED STRAIGHT AND PICK UP5
LEARNERS AT QWABE RESIDENCE, THEN U-TURN TO 7537, TURN LEFT, PROCEED STRAIGHT PASS MAHLAKAZA GARDENS CONTINUE STRAIGHT,
TURN RIGHT ONTO UNNAMED ROAD AND PICK UP4 LEARNERS AT MTHIYANE RESIDENCE, PROCEED TO KWACEBEKHULU RESIDENCE AND PICK UP1
LEARNER, PROCEED STRAIGHT TO HLABISA RESIDENCE AND PICK UP2 LEARNERS, MAKE A U-TURN TO 7537, TURN RIGHT AND PROCEED STRAIGHT,
PASS AMANDOSI PRIMARY SCHOOL AT THE4 WAY STOP, TURN RIGHT AND PROCEED STRAIGHT, TURN LEFT ONTO MDLEBE MPUMA ROAD CONTINUE
STRAIGHT, TURN RIGHT ONTO IMPALA STREET CONTINUE STRAIGHT PASS UCCSA CHURCH, TURN LEFT ON UMGAKLA STREET, PROCEED STRAIGHT
AND REACH MZINGWENYA PRIMARY SCHOOL TO DROP OFF ALL LEARNERS.

I THEN GO BACK HOME TO PARK THE VEHICLE, THEN USING THE SAME ROUTE TO DROP THEM AT THEIR HOMES.

This gazette is also available free online at www.gpwonline.co.za

Vehicle Type: OTHER

8)

1 X 0 (SEATED) 10)



LGKZNG13-2022-JUN

REGION: ALL

1) Application Number: APP0139824

Applicant: NL MAPHUMULO 3) ID NO. 6411020672088

Association: PINETOWN TAXI OWNERS ASSOCIATION(LINKRD)

Existing Licence Holder: MJ MAPHUMULO 5)

ID NO. 6408065328089

Type of application: DECEASED TRANSFER AND NEW OPERATING

Vehicle Type: MINIBUS TAXI 9)

11) Region: DURBAN WEST

7)

Gazette Number: LGKZNG13-2022-JUN 2)

Applicant Address: 4) 19 PALM PLACE WYEBANK

3610

6)

Existing Licence Holder Address:
09 PALM PLACE
WYBANK, PINETOWN
KWAZULU NATAL KWA-ZULU NATAL

Operating Licence Number: LKNKZN016992 8)

1 X 9-16 (SEATED) + 0 (STANDING) 10)

12.1 2206RK21004R00049630 - PINETOWN TO DURBAN

FROM LINK ROAD TAXI RANK IN PINETOWN, LEFT INTO FORD ROAD, INTO CHAPEL STREET, RIGHT INTO CROMPTON STREET, LEFT INTO UNDERWOOL ROAD ALONG BARTLETT ROAD, STAPPLETON ROAD, ENTABENI ROAD AND CARVELL ROAD TO MAIN ROAD (M) AND PROCEED ALONG M5 WHICH BECOMES SARNIA ROAD INTO UMBILO (R102), RIGHT INTO BEREA ROAD, INTO LANCERS ROAD, LEFT INTO WARWICK AVENUE, RIGHT INTO ALICE STREET, RIGHT INTO SOLDIERS WAY, LEFT INTO COMMERCIAL ROAD. LEFT INTO ALIWAL STREET, LEFT INTO ORDNANCE ROAD, INTO LEOPOLD STREET, LEFT INTO MARKET ROAD AND PROCEED TO RANK95 ON MARKET ROAD.

RETURN.

1.1. FROM RANK 95 IN MARKET ROAD, LEFT INTO MOORE ROAD, RIGHT INTO (M4) SOUTHERN FREEWAY, TAKE OFF RAMP RIGHT INTO M7 (EDWIN SWALES DRIVE), RIGHT INTO SARNIA ROAD (M5) TO ROSSBURGH TAXI RANK 95 AND RETURN ALONG SARNIA ROAD (M5) WHICH BECOMES MAIN ROAD, UNDERWOOD ROAD, LEFT INTO OLD MAIN ROAD, LEFT INTO MOODIE STREET, RIGHT INTO HILL STREET, LEFT INTO LINK ROAD AND PROCEED TO THE LINK ROAD TAXI RANK IN PINETOWN.

ALTERNATIVE.

1.2. FROM RANK 95 IN MARKET ROAD FOLLOW THE SAME ROUTE AS IN 1.1 UP TO THE INTERSECTION BETWEEN SARNIA AND STELLA ROAD THEN PROCEED LEFT INTO AND ALONG STELLA ROAD UNTIL ITS JUNCTION WITH SARNIA ROAD AND PROCEED TO LINK ROAD TAXI RANK AS INI.1.



LGKZNG13-2022-JUN

REGION: ALL

1) Application Number: APP0139825

3) Applicant: NL MAPHUMULO ID NO. 6411020672088

Association: PINETOWN TAXI OWNERS ASSOCIATION(LINKRD)

5) Existing Licence Holder: MJ MAPHUMULO ID NO. 6408065328089

7) Type of application: DECEASED TRANSFER AND NEW OPERATING LICENCE

9) Vehicle Type: MINIBUS TAXI

11) Region: DURBAN WEST

2) Gazette Number: LGKZNG13-2022-JUN

4) Applicant Address: 19 PALM PLACE WYEBANK 3610

6) Existing Licence Holder Address: P O BOX 2292

P O BOX 2292 PINETOWN 3600

8) Operating Licence Number: LGKZN1503000013

10) 1 X 9-16 (SEATED) + 0 (STANDING)

12.1 2206RK21004R00049630 - PINETOWN TO DURBAN

FROM LINK ROAD TAXI RANK IN PINETOWN, LEFT INTO FORD ROAD, INTO CHAPEL STREET, RIGHT INTO CROMPTON STREET, LEFT INTO UNDERWOOD ROAD ALONG BARTLETT ROAD, STAPPLETON ROAD, ENTABENI ROAD AND CARVELL ROAD TO MAIN ROAD (M) AND PROCEED ALONG M5 WHICH BECOMES SARNIA ROAD INTO UMBILO (R102), RIGHT INTO BEREA ROAD, INTO LANCERS ROAD, LEFT INTO WARWICK AVENUE, RIGHT INTO ALICE STREET, RIGHT INTO SOLDIERS WAY, LEFT INTO COMMERCIAL ROAD. LEFT INTO ALIWAL STREET, LEFT INTO ORDNANCE ROAD, INTO LEOPOLD STREET, LEFT INTO MARKET ROAD AND PROCEED TO RANK95 ON MARKET ROAD.

RETURN

1.1. FROM RANK 95 IN MARKET ROAD, LEFT INTO MOORE ROAD, RIGHT INTO (M4) SOUTHERN FREEWAY, TAKE OFF RAMP RIGHT INTO M7 (EDWIN SWALES DRIVE), RIGHT INTO SARNIA ROAD (M5) TO ROSSBURGH TAXI RANK 95 AND RETURN ALONG SARNIA ROAD (M5) WHICH BECOMES MAIN ROAD, UNDERWOOD ROAD, LEFT INTO OLD MAIN ROAD, LEFT INTO MOODIE STREET, RIGHT INTO HILL STREET, LEFT INTO LINK ROAD AND PROCEED TO THE LINK ROAD TAXI RANK IN PINETOWN.

ALTERNATIVE.

1.2. FROM RANK 95 IN MARKET ROAD FOLLOW THE SAME ROUTE AS IN 1.1 UP TO THE INTERSECTION BETWEEN SARNIA AND STELLA ROAD THEN PROCEED LEFT INTO AND ALONG STELLA ROAD UNTIL ITS JUNCTION WITH SARNIA ROAD AND PROCEED TO LINK ROAD TAXI RANK AS INI.1.



LGKZNG13-2022-JUN

REGION: ALL

1) Application Number: APP0139835

Applicant: NL MAPHUMULO ID NO. 6411020672088 3)

Association: PINETOWN TAXI OWNERS ASSOCIATION(LINKRD)

Existing Licence Holder: MJ MAPHUMULO 5)

ID NO. 6408065328089

Type of application: DECEASED TRANSFER AND NEW OPERATING LICENCE 7)

Vehicle Type: MINIBUS TAXI

11) Region: DURBAN WEST

9)

Gazette Number: LGKZNG13-2022-JUN 2)

Applicant Address: 4) 19 PALM PLACE WYEBANK 3610

Existing Licence Holder Address: P O BOX 2292 6)

PINETOWN 3600

8) Operating Licence Number: LGKZN1503000012

1 X 9-16 (SEATED) + 0 (STANDING)

10)

12.1 2206RK21004R00049630 - PINETOWN TO DURBAN

FROM LINK ROAD TAXI RANK IN PINETOWN, LEFT INTO FORD ROAD, INTO CHAPEL STREET, RIGHT INTO CROMPTON STREET, LEFT INTO UNDERWOOD ROAD ALONG BARTLETT ROAD, STAPPLETON ROAD, ENTABENI ROAD AND CARVELL ROAD TO MAIN ROAD (M) AND PROCEED ALONG M5 WHICH BECOMES SARNIA ROAD INTO UMBILO (R102), RIGHT INTO BEREA ROAD, INTO LANCERS ROAD, LEFT INTO WARWICK AVENUE, RIGHT INTO ALICE STREET, RIGHT INTO SOLDIERS WAY, LEFT INTO COMMERCIAL ROAD. LEFT INTO ALIWAL STREET, LEFT INTO ORDNANCE ROAD, INTO LEOPOLD STREET, LEFT INTO MARKET ROAD AND PROCEED TO RANK95 ON MARKET ROAD.

RETURN

1.1. FROM RANK 95 IN MARKET ROAD, LEFT INTO MOORE ROAD, RIGHT INTO (M4) SOUTHERN FREEWAY, TAKE OFF RAMP RIGHT INTO M7 (EDWIN SWALES DRIVE), RIGHT INTO SARNIA ROAD (M5) TO ROSSBURGH TAXI RANK 95 AND RETURN ALONG SARNIA ROAD (M5) WHICH BECOMES MAIN ROAD, UNDERWOOD ROAD, LEFT INTO OLD MAIN ROAD, LEFT INTO MOODIE STREET, RIGHT INTO HILL STREET, LEFT INTO LINK ROAD AND PROCEED TO THE LINK ROAD TAXI RANK IN PINETOWN.

ALTERNATIVE.

1.2. FROM BANK 95 IN MARKET ROAD FOLLOW THE SAME ROUTE AS IN 1.1 UP TO THE INTERSECTION BETWEEN SARNIA AND STELLA ROAD THEN PROCEED LEFT INTO AND ALONG STELLA ROAD UNTIL ITS JUNCTION WITH SARNIA ROAD AND PROCEED TO LINK ROAD TAXI RANK AS IN: 1



LGKZNG13-2022-JUN

REGION: ALL

1)	Application Number: APP0140106	2)	Gazette Number: LGKZNG13-2022-JUN	
3)	Applicant: M SHANGE ID NO. 7701100489083 Association: MPUMALANGA AND DISTRICT TAXI ASSOCIATION	4)	Applicant Address: D22 CELE ROAD MPUMALANGA TOWNSHIP HAMMERSDALE 3699	
5)	Existing Licence Holder: MV SHANGE ID NO. 5003215350082	6)	Existing Licence Holder Address: P O BOX 10177 HAMMARSDALE 3700	
7)	Type of application: DECEASED TRANSFER AND NEW OPERATING LICENCE	8)	Operating Licence Number: LGKZN1503000889	
9)	Vehicle Type: MINIBUS	10)	1 X 15 (SEATED) + 0 (STANDING)	
11)	Region: DURBAN WEST			
12.1	22065P22065Q00052034 - MPUMALANGA TAXI RANK TO CATO RIDGE AND A	BBATOIF	l.	
	FROM MPUMALANGA TAXI RANK – MEYIWA MAIN ROAD, TURN LEFT 2011 ST TURN LEFT P423 / EDDY HAGAN, DRIVE INTO CATO RIDGE ABBATTOIR TAXI	REET, T RANK A	URN RIGHT74095 STREET, TURN LEFT P385 BECOMING R103/P1-3, ND RETURN BACK ON THE SAME ROUTE.	
12.2	22065P22065F10052033 - MPUMALANGA – CAMPERDOWN.			
	INBOUND: FROM MPUMALANGA. ROUTE: P385, N3, P418, CHURCH STREET, VR PLANK SQUARE TO CAMPERI	DOWN TA	AXI RANK- ADJACENT TO CAMPERDOWN STATION (KPC0021).	
	OUTBOUND: FROM CAMPERDOWN TAXI RANK – ADJACENT TO CAMPERDO' ROUTE: VR PLANK SQUARE, SHEPSTONE, BISHOP, P418, N3, P385 TO MPUM			
12.3	22065P22065P00052035 - MPUMALANGA TAXI RANK TO UMLAAS ROAD.			
	INBOUND: FROM MPUMALANGA TAXI RANK, TURN RIGHT TO MEYIWA MAIN ROAD, TURN LEFT2011 STREET, TURN RIGHT74095 STREET, TURN LEFT P385, TURN LEFT R603. ROUTE: GEORGEDALE, CATO RIDGE, CAMPERDOWN DESTINATION UMLAAS ROAD.			
	OUTBOUND: FROM UMLAAS ROAD, R603, N3, MPUMALANGA / INCHANGA / CATO RIDGE OFF-RAMP- JOIN R103, TURN RIGHT GEORGEDALE ROAD, MEYIWA MAIN ROAD. ROUTE: CAMPERDOWN, CATO RIDGE, GEORGEDALE DESTINATION MPUMALANGA TOWNSHIP (ALL SECTIONS INCLUDING EMALANGENI).			
12.4	22065P2202EN10052039 - MPUMALANGA TAXI RANK TO ESTCOURT.	TEANUA	TOWNSHIN (ALL SECTIONS INCLUDING EMALANGEM).	
	INBOUND: FROM MPUMALANGA TAXI RANK, TURN RIGHT TO MEYIWA MAIN ROAD, GEORGEDALE ROAD, JOIN RI03,N3, OFF RAMP ESTCOURT, HARDING STREET, ALEXANDRA STREET TO ESTCOURT TAXI RANK.			
	OUTBOUND: FROM ESTCOURT TAXI RANK – ALEXANDRA STREET – HARDING STREET TO R103, JOIN N3 DURBAN, MPUMALANGA, INCHANGA, CATO RIDGE, OFF RANK JOIN R103, TURN RIGHT GEORGEDALE ROAD – MEYIWA MAIN ROAD TO MPUMALANGA TOWNSHIP (ALL SECTIONS AND EMALANGENI).			
12.5	22065P22019O10052040 - MPUMALANGA TAXI RANK TO MATATIELE.			
	INBOUND: FROM MPUMALANGA TAXI RANK, TURN RIGHT TO MEYIWA ROAD, TURN LEFT TO GEORGEDALE ROAD, JOIN R03, N3 TO PIETERMARITZBURG, AND TURN OFF TO R56 UMLAAS ROAD.			
	ROUTE: RICHMOND, IXOPO, UMZIMKHULU, KOSTAD TO OFFLOAD MATATIELE, MARKET STREET, STATION ROAD, INTO MATATIELE TAXI RANK.			
	OUTBOUND: FROM MATATIELE TAXI RANK, STATION ROAD, MARKET ROAD56 TO UMLAAS ROAD ROUTE: UMLAAS ROAD, CAMPERDOWN, CATO RIDGE GEORGEDALE TO MPUMALANGA TOWNSHIP AND EMALANGENI.			
12.6	22065K2206R400052047 - MPUMALANGA TO WESTMEAD.			
	FROM MPUMALANGA TAXI RANK ON MEYIWA MAIN ROAD, TURN LEFT2011 STREET, TURN RIGHT74095 STREET, TURN RIGHT P385, TURN RIGHT N3, PASS MARIANHILL TOLL PLAZA, LEFT RICHMOND ROAD, LEFT WESTMEAD ROAD, LEFT ALEXANDER ROAD, RIGHT TRAFFORD ROAD, LEFT RICHMOND ROAD, LEFT SWANFIELD ROAD, LEFT INTO TAXI HOLDING ON COMMERCIAL ROAD AND RETURN BACK ON THE SAME ROUTE TO ALL UNITS WITHIN MPUMALANGA			
12.7	22065K2206LS00052048 - MPUMALANGA TAXI RANK TO DURBAN.			
	FROM MPUMALANGA TAXI RANK ON MEYIWA MAIN ROAD, TURN LEFT2011 STREET, TURN RIGHT74095 STREET, TURN RIGHT P385, TURN RIGHT N3, PASS MARRIANHILL TOLL PLAZA, OR N8, LEFT M13, LEFT OLD MAIN ROAD PINETOWN, RIGHT STAPLETON ROAD, LEFT M13, LEFT M3, TURN LEFT INTO BEREA ROAD NORTH, RIGHT INTO BEREA ROAD, INTO WEST STREET, LEFT TURN RUSSELL STREET AND RANK AT THE INTERSECTION OF RUSSELL STREET AND PINE STREET.			
	ALTERNATIVE ROUTE.			
	FROM BEREA ROAD NORTH, INTO OLD DUTCH ROAD, INTO ALICE STREET, TURN RIGHT INTO GREY STREET, BECOMING BROAD STREET, RIGHT TURN SMITH STREET, RIGHT TURN RUSSELL STREET AND PROCEED TO RANK AS ABOVE, RETURN TRIP- FROM RANK AT THE INTERSECTION OF PINE STREET, LEFT TURN INTO NB, FROM THE N3 DRIVE BACKWARDS ON THE SAME ROUTE AS THE FORWARD TRIP.			
12.8	22065K22065K00052050 - CHARTER SERVICE.			
	FROM MPUMALANGA TAXI RANK TO POINT WITHIN THE PROVINCE OF KZN	ONLY.NO	O PICKING UP OR SETTING DOWN OF PASSENGERS EN ROUTE.	



GAZETTE LGKZNG13-2022-JUN

REGION: ALL

12.9 22065P22068T10052032 - MPUMALANGA - PIETERMARITZBURG (VIA CHURCH STREET).

INBOUND: FROM MPUMALANGA, P385, N3, N3/P338 (UMLAAS ROAD) INTERCHANGE, N3, MARKET ROAD INTERCHANGE, N3, BHAMBATHA (GREYTOWN), CHURCH, MASUKWANA (EAST), BOOM STREET TO BOOM / RETIEF TAXI TERMINAL (KPŒ013).

OUTBOUND: FROM BOOM / TAXI TERMINAL (KP0013), BOOM STREET, MASUKWANA STREET (EAST), ECHO ROAD, ORTHMANN, NB, N3/P338 (UMLAAS ROAD), INTERCHANGE, N3, P385.

ALTERNATIVE - INBOUND

(A) P385, N3, P418, CHURCH STREET, VR PLANK SQUARE (CAMPERDOWN TAXI RANK KPX0021, VR PLANK SQUARE, SHEPSTONE, BISHOP, P418, N3 / P338 (UMLAAS ROAD) INTERCHANGE, N3, MARKET ROAD INTERCHANGE, N3, BHAMBATHA (GREYTOWN), CHURCH STREET, MASUKWANA (EAST),

(B) P385, N3, P418, CHURCH STREET, VR PLANK SQUARE (CAMPERDOWN TAXI RANK KPX0021), VR PLANK SQUARE, SHEPSTONE, BISHOP, P418, N3 / P338 (UMLAAS ROAD), INTERCHANGE, N3, MARKET ROAD INTERCHANGE, N3, ARMITAGE, CHATTERTON, BOSHOFF, BOOM STREET, RETIEF STREET, PIETERMARITZ STREET, PINE STREET, BOOM STREET.

(A) BOOM STREET, MASUKWANA (EAST), ECHO, ORTHMANN, N3, N3 / P338 (UMLAAS ROAD) INTERCHANGE, P418, CHURCH STREET, VR PLANK SQUARE, SHEPSTONE, BISHOP, P418, N3, P385.

RESTRICTIONS: ALONG MARKET ROAD, OFF-RAMP TO MARKET ROAD, ON-RAMP, ONLY OFFLOADING OF PASSENGERS IS PERMITTED. THE LOADING OF PASSENGERS ALONG THIS SECTION OF THE ROUTE IS NOT PERMITTED.

12.10 22065P22065P00052043 - MPUMALANGA TO HAMMERSDALE

FROM (ORIGIN): MPUMALANGA TAXI RANK ON MEYIWA MAIN ROAD, TURN LEFT2011 STREET, TURN RIGHT74095 STREET, TURN RIGHT P385, RIGHT TURN KELY ROAD, TURN LEFT ANDERSON ROAD ELANGENI INDUSTRIES AND RETURN BACK ON THE SAME ROUTE TO ALL UNITS WITHIN MPUMALANGA (INCLUDING EMALANGENI)

22065P2206RK00052046 - MPUMALANGA TAXI RANK TO PINETOWN. 12.11

> 8. FROM MPUMALANGA TAXI RANK ON MEYIWA MAIN ROAD, TURN LEFT2011 STREET, TURN RIGHT74095 STREET, TURN RIGHT P385, TURN RIGHT N3, LEFT M13, PASS EVERTON, MAYTIME STORES, KLOOF, LEFT TURN OLD MAIN ROAD, RIGHT ANDERSON ROAD, LEFT TURN STANFIELD LANE, RIGHT INTO HILL STREET BUS RANK AND RETURN BACK ON THE SAME ROUTE TO ALL UNITS WITHIN MPUMALANGA.



1)

3)

5)

GAZETTE

LGKZNG13-2022-JUN

in the same of the	Province of KwaZulu-Natal		REGION: ALL
Application Nu	mber: APP0140108	2)	Gazette Number: LGKZNG13-2022-JUN
Applicant: M SI	HANGE	4)	Applicant Address:

4) D22 CELE ROAD MPUMALANGA TOWNSHIP ID NO. 7701100489083 Association: MPUMALANGA AND DISTRICT TAXI ASSOCIATION HAMMERSDALE

3699 Existing Licence Holder: MJ SHANGE **Existing Licence Holder Address:** 6) ID NO. 5102030414089 D22 CELE ROAD

MPUMALANGA KWAZULU NATAL 3699

Type of application: DECEASED TRANSFER AND NEW OPERATING LICENCE 7) 8) Operating Licence Number: LGKZN1503001022

Vehicle Type: MINIBUS TAXI 1 X 9-16 (SEATED) + 0 (STANDING) 9) 10)

11) Region: DURBAN WEST 12.1 22065P22065Q00052034 - MPUMALANGA TAXI RANK TO CATO RIDGE AND ABBATOIR.

FROM MPUMALANGA TAXI RANK – MEYIWA MAIN ROAD, TURN LEFT 2011 STREET, TURN RIGHT 74095 STREET, TURN LEFT P365 BECOMING R103/P1-3, TURN LEFT P423 / EDDY HAGAN, DRIVE INTO CATO RIDGE ABBATTOIR TAXI RANK AND RETURN BACK ON THE SAME ROUTE.

12.2 22065P22065F10052033 - MPUMALANGA - CAMPERDOWN

INBOUND: FROM MPUMALANGA.
ROUTE: P385, N3, P418, CHURCH STREET, VR PLANK SQUARE TO CAMPERDOWN TAXI RANK- ADJACENT TO CAMPERDOWN STATION (KPC0021).

OUTBOUND: FROM CAMPERDOWN TAXI RANK – ADJACENT TO CAMPERDOWN STATION (KPC0021) ROUTE: VR PLANK SQUARE, SHEPSTONE, BISHOP, P418, N3, P385 TO MPUMALANGA.

12.3 22065P22065P00052035 - MPUMALANGA TAXI RANK TO UMLAAS ROAD

INBOUND: FROM MPUMALANGA TAXI RANK, TURN RIGHT TO MEYIWA MAIN ROAD, TURN LEFT2011 STREET, TURN RIGHT74095 STREET, TURN LEFT P385, TURN LEFT R603

BOUTE: GEORGEDALE CATO RIDGE CAMPERDOWN DESTINATION LIMI AAS BOAD

OUTBOUND: FROM UMLAAS ROAD, R603, N3, MPUMALANGA / INCHANGA / CATO RIDGE OFF-RAMP- JOIN R103, TURN RIGHT GEORGEDALE ROAD,

NOLTIVE MAINT TOOL.

ROUTE: CAMPERDOWN, CATO RIDGE, GEORGEDALE DESTINATION MPUMALANGA TOWNSHIP (ALL SECTIONS INCLUDING EMALANGENI).

22065P2202EN10052039 - MPUMALANGA TAXI RANK TO ESTCOURT. 12.4

INBOUND: FROM MPUMALANGA TAXI RANK, TURN RIGHT TO MEYIWA MAIN ROAD, GEORGEDALE ROAD, JOIN RI03,N3, OFF RAMP ESTCOURT, HARDING STREET, ALEXANDRA STREET TO ESTCOURT TAXI RANK.

OUTBOUND: FROM ESTCOURT TAXI RANK – ALEXANDRA STREET – HARDING STREET TO R103, JOIN N3 DURBAN, MPUMALANGA, INCHANGA, CATO RIDGE, OFF RANK JOIN R103, TURN RIGHT GEORGEDALE ROAD – MEYIWA MAIN ROAD TO MPUMALANGA TOWNSHIP (ALL SECTIONS AND EMALANGENI).

12.5 22065P22019O10052040 - MPUMALANGA TAXI RANK TO MATATIELE.

> INBOUND: FROM MPUMALANGA TAXI RANK, TURN RIGHT TO MEYIWA ROAD, TURN LEFT TO GEORGEDALE ROAD, JOIN 1903, N3 TO PIETERMARITZBURG, AND TURN OFF TO R56 UMLAAS ROAD.
> ROUTE: RICHMOND, IXOPO, UMZIMKHULU, KOSTAD TO OFFLOAD MATATIELE, MARKET STREET, STATION ROAD, INTO MATATIELE TAXI RANK.

OUTBOUND: FROM MATATIELE TAXI RANK, STATION ROAD, MARKET ROAD,56 TO UMLAAS ROAD ROUTE: UMLAAS ROAD, CAMPERDOWN, CATO RIDGE GEORGEDALE TO MPUMALANGA TOWNSHIP AND EMALANGENI.

12.6 22065K2206R400052047 - MPUMALANGA TO WESTMEAD.

> FROM MPUMALANGA TAXI RANK ON MEYIWA MAIN ROAD, TURN LEFT2011 STREET, TURN RIGHT74095 STREET, TURN RIGHT P385, TURN RIGHT N3, PASS MARIANHILL TOLL PLAZA, LEFT RICHMOND ROAD, LEFT WESTMEAD ROAD, LEFT ALEXANDER ROAD, RIGHT TRAFFORD ROAD, LEFT RICHMOND ROAD, LEFT SWANFIELD ROAD, LEFT INTO TAXI HOLDING ON COMMERCIAL ROAD AND RETURN BACK ON THE SAME ROUTE TO ALL UNITS WITHIN MPUMALANGA

12.7 22065K2206LS00052048 - MPUMALANGA TAXI RANK TO DURBAN

> FROM MPUMALANGA TAXI RANK ON MEYIWA MAIN ROAD, TURN LEFT2011 STREET, TURN RIGHT74095 STREET, TURN RIGHT P385, TURN RIGHT N3, PASS MARRIANHILL TOLL PLAZA, OR NILLEET MIS LEFT OLD MAIN BOAD PINETOWN, BIGHT STAPLETON BOAD, LEFT MIS LEFT NIS TURN LEFT INTO BEREA ROAD NORTH, RIGHT INTO BEREA ROAD, INTO WEST STREET, LEFT TURN RUSSELL STREET AND RANK AT THE INTERSECTION OF RUSSELL STREET AND PINE STREET.

ALTERNATIVE ROUTE.

FROM BEREA ROAD NORTH, INTO OLD DUTCH ROAD, INTO ALICE STREET, TURN RIGHT INTO GREY STREET, BECOMING BROAD STREET, RIGHT TURN SMITH STREET, RIGHT TURN RUSSELL STREET AND PROCEED TO RANK AS ABOVE, RETURN TRIP-FROM RANK AT THE INTERSECTION OF PINE STREET, LEFT TURN INTO N3, FROM THE N3 DRIVE BACKWARDS ON THE SAME ROUTE AS THE FORWARD TRIP.

12.8 22065K22065K00052050 - CHARTER SERVICE.

FROM MPUMALANGA TAXI RANK TO POINT WITHIN THE PROVINCE OF KZN ONLY.NO PICKING UP OR SETTING DOWN OF PASSENGERS EN ROUTE.



LGKZNG13-2022-JUN

REGION: ALL

12.9 22065P22068T10052032 - MPUMALANGA - PIETERMARITZBURG (VIA CHURCH STREET).

INBOUND: FROM MPUMALANGA, P385, N3, N3/P338 (UMLAAS ROAD) INTERCHANGE, N3, MARKET ROAD INTERCHANGE, N3, BHAMBATHA (GREYTOWN), CHURCH, MASUKWANA (EAST), BOOM STREET TO BOOM / RETIEF TAXI TERMINAL (KPŒ013).

OUTBOUND: FROM BOOM / TAXI TERMINAL (KP0013), BOOM STREET, MASUKWANA STREET (EAST), ECHO ROAD, ORTHMANN, NB, N3/P338 (UMLAAS ROAD), INTERCHANGE, N3, P385.

ALTERNATIVE - INBOUND

(A) P385, N3, P418, CHURCH STREET, VR PLANK SQUARE (CAMPERDOWN TAXI RANK KPX0021, VR PLANK SQUARE, SHEPSTONE, BISHOP, P418, N3 / P338 (UMLAAS ROAD) INTERCHANGE, N3, MARKET ROAD INTERCHANGE, N3, BHAMBATHA (GREYTOWN), CHURCH STREET, MASUKWANA (EAST),

(B) P385, N3, P418, CHURCH STREET, VR PLANK SQUARE (CAMPERDOWN TAXI RANK KPX0021), VR PLANK SQUARE, SHEPSTONE, BISHOP, P418, N3 / P338 (UMLAAS ROAD), INTERCHANGE, N3, MARKET ROAD INTERCHANGE, N3, ARMITAGE, CHATTERTON, BOSHOFF, BOOM STREET, RETIEF STREET, PIETERMARITZ STREET, PINE STREET, BOOM STREET.

(A) BOOM STREET, MASUKWANA (EAST), ECHO, ORTHMANN, N3, N3 / P338 (UMLAAS ROAD) INTERCHANGE, P418, CHURCH STREET, VR PLANK SQUARE, SHEPSTONE, BISHOP, P418, N3, P385.

RESTRICTIONS: ALONG MARKET ROAD, OFF-RAMP TO MARKET ROAD, ON-RAMP, ONLY OFFLOADING OF PASSENGERS IS PERMITTED. THE LOADING OF PASSENGERS ALONG THIS SECTION OF THE ROUTE IS NOT PERMITTED.

12.10 22065P22065P00052043 - MPUMALANGA TO HAMMERSDALE

FROM (ORIGIN): MPUMALANGA TAXI RANK ON MEYIWA MAIN ROAD, TURN LEFT2011 STREET, TURN RIGHT74095 STREET, TURN RIGHT P385, RIGHT TURN KELY ROAD, TURN LEFT ANDERSON ROAD ELANGENI INDUSTRIES AND RETURN BACK ON THE SAME ROUTE TO ALL UNITS WITHIN MPUMALANGA (INCLUDING EMALANGENI)

22065P2206RK00052046 - MPUMALANGA TAXI RANK TO PINETOWN. 12.11

> 8. FROM MPUMALANGA TAXI RANK ON MEYIWA MAIN ROAD, TURN LEFT2011 STREET, TURN RIGHT74095 STREET, TURN RIGHT P385, TURN RIGHT N3, LEFT M13, PASS EVERTON, MAYTIME STORES, KLOOF, LEFT TURN OLD MAIN ROAD, RIGHT ANDERSON ROAD, LEFT TURN STANFIELD LANE, RIGHT INTO HILL STREET BUS RANK AND RETURN BACK ON THE SAME ROUTE TO ALL UNITS WITHIN MPUMALANGA.



LGKZNG13-2022-JUN

REGION: ALL

Applicant:

MAHARAJS COACH AND BUS HIRE CC ID NO. 1999/005651/23

Association: NOT AVAILABLE 3)

Existing Licence Holder: NOT APPLICABLE ID NO. NOT APPLICABLE 5)

Type of application: NEW OPERATING LICENCE

Vehicle Type: BUS

11) Region: UMGUNGUNDLOVU

KZPRERC2755527 - the conveyance of persons on a particular bus route. as per annexure "a" attached pmb257947/2

Applicant Address: 4)

PO BOX 7924 CUMBERWOOD 3235

2)

Existing Licence Holder Address: NOT APPLICABLE 6)

Operating Licence Number: LGKZN0401000183 8)

Gazette Number: LGKZNG13-2022-JUN

1 X 64 (SEATED) + 0 (STANDING) 10)



LGKZNG13-2022-JUN REGION: ALL

1)	Application Number: APP0140184	2)	Gazette Number: LGKZNG13-2022-JUN
3)	Applicant: M SHANGE ID NO. 7701100489083 Association: MPUMALANGA AND DISTRICT TAXI ASSOCIATION	4)	Applicant Address: D22 CELE ROAD MPUMALANGA TOWNSHIP HAMMERSDALE 3699
5)	Existing Licence Holder: MJ SHANGE ID NO. 5102030414089	6)	Existing Licence Holder Address: D22 CELE ROAD MPUMALANGA KWAZULU NATAL 3699
7)	Type of application: DECEASED TRANSFER	8)	Operating Licence Number: LGKZN1503000179
9)	Vehicle Type: MINIBUS	10)	1 X 15 (SEATED) + 0 (STANDING)
11)	Region: DURBAN WEST		
12.1	22065P22065F10052033 - MPUMALANGA – CAMPERDOWN.		
	INBOUND: FROM MPUMALANGA. ROUTE: P385, N3, P418, CHURCH STREET, VR PLANK SQUARE TO CAMPERDOWN TAXI RANK-ADJACENT TO CAMPERDOWN STATION (KPC0021).		
	OUTBOUND: FROM CAMPERDOWN TAXI RANK – ADJACENT TO CAMPERDOWN STATION (KPC0021) ROUTE: VR PLANK SQUARE, SHEPSTONE, BISHOP, P418, N3, P385 TO MPUMALANGA.		
12.2	22065K22065K00052050 - CHARTER SERVICE.		

FROM MPUMALANGA TAXI RANK TO POINT WITHIN THE PROVINCE OF KZN ONLY.NO PICKING UP OR SETTING DOWN OF PASSENGERS EN ROUTE.



LGKZNG13-2022-JUN

REGION: ALL

Application Number: APP0140315 1)

> Applicant: MS MNGONYAMA ID NO. 8911225667088

Association: UMZIMKHULU TAXI OWNERS ASSOCIATION

Existing Licence Holder: NOT APPLICABLE **ID NO.** NOT APPLICABLE 5)

Type of application: NEW OPERATING LICENCE 7)

Vehicle Type: MINIBUS 9)

3)

11) Region: HARRY GWALA

- Gazette Number: LGKZNG13-2022-JUN 2)
- Applicant Address: 4) P O BOX 606 UMZIMKULU 3297
- Existing Licence Holder Address: NOT APPLICABLE 6)

Operating Licence Number: NOTAVAILABLE

1 X 15 (SEATED) + 0 (STANDING) 10)

2202D422024E10136609 - UMZIMKHULU RIVERSIDE TO KOKSTAD.

FROM UMZIMKHULU(RIVERSIDE) TAXI RANK PROCEED AND PASS NYANISWENI LOCATION CROSS RAILWAY LINE PROCEED SIDIKEDENI LOCATION FHOM UMZIMKHULU(HIVEHSIDE) LAXLHARK PHOCEED AND PASS NYANIVENI LOCATION CHOSS HAILWAY LINE PHOCEED SIDIKEDENI LOCATION PROCEED AND PROCEED AND PASS HAILWAY LINE PHOCEED AND PASS HAILWAY LINE PHOCEED AND PASS BAWINILE STORE AND TRISKENI POLICE STATION PROCEED AND PASS BAWINILE STORE AND PASS BHISHOBI PROCEED AND PASS NOMARHANKANA LOCATION PROCEED AND PASS MKANGALA LOCATION, DONTSU MLEZANA PROCEED AND PASS DRSIN LOCATION AND PASS MABHOKISI FARM PROCEED AND PASS BARHELWAR GARAGE PROCEED AND PASS HORD FASS WAS MARHELWAR PROCEED AND PASS HAILWAY STORM PROCEED AND PASS HAILWAY STORM PROCEED AND PASS HAILWAY STORM PASS HAILWAY STORM PASS HAILWAY SCHOOL AND PASS SHELL GARAGE PROCEED AND PASS POLICE STATION TURN LEFT TO KOKSTAD TAXI RANK AND RETURN ON THE SAME ROUTE. THERE ARE PICK-UPS AND DROP-OFF

8)

- 12.2 3100LL21007710047955 - FROM UMZIMKULU TO DESTINATION :HARDING FROM UMZIMKULU TAXI RANK TURN RIGHT JOIN R56 PROCEED AND PASS CLYDESDALE PROCEED AND PASS IBISI TOWNSHIP PROCEED AND PASS CLYDESDALD PASS IBISI TOWNSHIP PROCEED AND PASS CLYDESDALE PROCEED AND PASS IBISI TOWNSHIP PROCEED AND PASS RIETVLEI SECONDARY SENIOR SECONDARY SCHOOL PROCEED AND TURN RIGHT TO RIETVLEI TAXI RANK AND HOSPITAL THERE ARE DROP-OFF AND PICK-UPS RETURN BACK AND TURN RIGHT JOIN RS6 PROCEED ABND TURN LEFT AT MAGALELA JOIN N2 DROP -OFF AND PICK-UPS PROCEED AND TURN RIGHT JOIN MARCHISON STREET AND CROSS MASGRAVE STREET PROCEED AND TURN LEFT JOIN FIELD STREET TO HARDING TAXI RANK AND RETURN ON THE SAME ROUTE.
- 3100LL21009710047056 FROM UM7IMKULU TAXLBANK TURN RIGHT JOIN R576 PROCEED PASS CLYDSDALE JLS S. PROCEED AND PASS IRISU SHIP 12.3 PROCEED AND PASS RIETYLEI LOCATION PROCEED AND PASS NGQUMARHENI JUCTION PROCEED AND TURN RIGHT JOIN R56, PASS WIMPY PROCEED AND JOIN HOPE STREET TURN RIGHT JOIN DOWER STREET TO KOKSTAD TAXI RANK AND RETURN ON THE SAME ROUTE.
- 3100LL21009Z10047953 UMZIMKULU TO KOKSTAD. 12.4

FROM UMZIMKULU TAXI RANK TURN RIGHT JOIN 1676 PROCEED AND PASS CLYDSDALE J.S.S. PROCEED AND PASS IBISI/SHIP PROCEED PASS RIETVLEI LOCATION PROCEED AND PASS, NGQUMARHENI JUNCTION PROCEED AND TURN RIGHT JOIN 166, PASS WIMPY PROCEED AND JOIN HOPE STREET PROCEED TURN RIGHT JOIN DOWER STREET TO KOKSTAD TAXI RANK AND RETURN ON THE SAME ROUTE.

12.5 3100LL2100D510047050 - UMZIMKULU TO MATATIFLE

STOULEZ TOUS TOUR TOWN TO MAINTHEED THE PROCEED AND PASS IBISI TOWNSHIP, RIETVLEI LOCATION PROCEED AND TURN RIGHT JOIN R56 PASS WIMPY, PROCEED JOIN HOPE STREET PROCEED AND TURN LEFT JOIN R56 PASS CEDAVILLE PROCEED AND TURN RIGHT JOIN MARKET STREET TO MATATIELE TAXI RANK AND RETURN ON THE SAME ROUTE.

12.6 3100LL22068T10047952 - UMZIMKULU - PIETERMARITZBURG

FROM UMZIMKHULU TAXI RANK TURN LEFT JOIN 766 PASS IXOPO PROCEED AND PASS RICHMOND PROCEED AND PASS THORNVILLE PROCEED AND JOIN ALEXANDER PROCEED TURN LEFT JOIN CHIEF ALBERT STREET PROCEED TURN RIGHT JOIN LANGALIBALELE STREET PROCEED TURN LEFT JOIN BOSCHOF TURN LEFT TO SHOPRITE PIETERMARITZBURG TAXI RANK AND RETURN ON THE SAME ROUTE.

12.7

3100LL2206LS10047062 - UMZIMKHULU TO DURBAN
UMZIMKHULU TAXI RANK TURN LEFT JOIN 766 PROCEED PASS IXOPO PASS RICHMOND PROCEED AND TURN RIGHT JOIN UMLAAS ROAD AND JOIN 18
PASS CAMPERDOWN PASS MARIAN HILL TOLL PLAZA PROCEED AND TURN LEFT TO M RICHMOND ROAD OFF RAMP TURN LEFT TO RICHMOND ROAD
PROCEED JOIN M31 OLD MAIN ROAD (DROP OFF) AND PROCEED AND TURN LIGHT TO CROMPTON ROAD TURN LEFT TO M3 PROCEED AND TURN
RIGHT TO BEREA ROAD JOIN WEST STREET AND TURN LEFT TO BROOK ROAD AND TURN TO DURBAN THEATRE LANE TAXI RANK.

PINETOWN ALTERNATIVE ROUTE:FROM UMZIMKULU TAXI RANK TURN RIGHT JOIN 156 PASS IXOPO, PASS RICHMOND TURN RIGHT TO UMLAAS ROAD JOIN N3 TAKE M13 OFF RAMP PROCEED ON M13 TURN LEFT TO M31 OLD MAIN ROAD (DROP OFF PROCEED AND TURN RIGHT TO CROMPTON TURN LEFT TO M13 JOIN N3 PROCEED TURN RIGHT TO BEREA ROAD JOIN WEST STREET AND TURN LEFT TO BROOK ROAD AND TURN RIGHT TO DURBAN THEATRE LANE TAXI RANK

RETURN ROUTE:FROM THEATRE LANE TAXI RANK JOIN WEST STREET TURN LEFT TO RUSSELL STREET TURN LEFT TO PINE STREET JOIN 18 PASS MARIAN HILL, PASS CAMPER DOWN TURN LEFT TO UNLAAS ROAD TURN LEFT TO 766 PASS RICHMOND PASS IXOPO PROCEED TURN RIGHT TO UMZIMKHULU TAXI RANK.

12.8 3100LL3100LI10047063 - UMZIMKULU - UMTATA

FROM UMZIMKULU TAXI RANK TURN RIGHT JOIN R56 PASS CLYDESDALE LOCATION PROCEED AND PASS IBISI LOCATION PROCEED AND PASS RIETVLEI LOCATION AND HOSPITAL PROCEED AND TURN LEFT JOIN № PASS MT. AYLIFP PASS MT. FRERE. THERE ARE DROP OFFS, PASS QUMBU. THERE ARE DROP OFFS PROCEED AND PASS TSOLO BRANCH PROCEED PASS NORTH CREST CROSS UMTATA BRIDGE PROCEED AND TURN RIGHT. JOIN EAGLE STREET TO UMTATA MAIN TAXI RANK AND RETURN ON THE SAME ROUTE.

12.9 3100LL3100LL00047956 - UMZIMKULU - BIFTVLFI

FROM UMZIMKHULU TAXI RANK TURN RIGHT JOIN R\$6 PROCEED AND PASS CLYDESDALE PASS MABHOLIDI BRANCH AND THERE ARE DROP-OFFS & PICK-UPS PASS STRAL HOEK BRANCH (DROP-OFF & PICK-UPS) PROCEED TO ELUTHUMENI THERE ARE (DROP-OFFS & PICK-UPS) PROCESS TO KWAZULU AND SLOVAS (DROP-OFFS & PICK-UPS) PROCESS TO DUZE & S.DAMOYI THERE ARE (DROP-OFFS & PICK-UPS) PROCEED AND CROSS AT AUTOMOTION TO ESIMPINTSHWENI & ESIMPLAHLENI (DROP-OFFS & PICK-UPS) PROCEED AND CROSS IBISI LOCATION TO ESIMPINTSHWENI & ESIMPLAHLENI (DROP-OFFS & PICK-UPS) PROCEED & CROSS ELUCINGWENI BRIDGE TO KOKSHILL STOP (DROP-OFF & PICK-UPS) PROCEED TO KWANKOSI STOP (DROP-OFFS & PICK-UPS) PROCEED AND CROSS DONKERHOEB BRANCH (DROP-OFFS & PICK-UPS) PROCEES AND PASS KWANOBILA SCHOOL & RIETVLEI J.S.S. PROCEED AND CROSS DONKERHOEK BRIDGE & PASS BRIDGE PASS ERHAWUKA BRANCH TURN RIGHT TAXI RANK AND RETURN ON THE SAME ROUTE.

3100LL31000500047954 - FROM UMZIMKHULU TAXI RANK TURN LEFT JOIN F66 PROCEED AND PASS CARISBROOK STATION PROCEED AND PASS AND HOPEWELL BRANCH AND TURN LEFT JOIN MARGARET STREET PASS IXOPO HIGH SCHOOL PROCEED AND PASS KFC AND TURN RIGHT TO IXOPO TAX RANK AND RETURN ONTHE ROUTE.

N.B.:THERE ARE PICK-UPS AND DROP-OFFS ALONG THE WAY. 12.10



LGKZNG13-2022-JUN

REGION: ALL

12.11	320AIL21007710047059 - DEPART FROM RIVERSIDE TO DESTINATION HARDING FROM UMZIMKULU (RIVERSIDE) TAXI RANK PROCEED AND PASS NYANISWENI LOCATION CROSS RAILWAY LINE PROCEED AND PASS SIDIKIDENI LOCATION, PROCEED AND PASS EGITON LOCATION, PROCEED AND PASS EGITON LOCATION, PROCEED AND PASS NTSIKENI PROCEED MALENGE BRIDGE PROCEED AND PASS BHISHOBHI TRIBAL AUTHORITY PROCEED AND PASS XAMA STORE AND CROSS MARHEWINI BRIDGE PROCEED AND PASS NOMARHANJANA LOCATION PROCEED AND PASS MAKANGALA LOCATION, DONTSU MLENZANA PROCEED TURN LEFT TO SINGISI FOREST PRODUCT PASS MPHURHU PLANTATION, NGUNJINI, NJUNGA, SEKELAN NCAMBELE KWAMADLATHU FARM, REDSDALE LOCATION, KWAFILE LOCATION LANGEWAGHT PLANTATION PROCEED TO NGQUIMARHENI JUCTION TURN LEFT JOIN R56 PROCEED AND PASS MDLANTSIMBI FOREST AND THEN PASS ENGELE FOREST AND PASS MGALELA SERVICE STATION TURN RIGHT JOIN N2 PROCEED AND PASS FOREST PLANTATION AND PASS GUY SAWMILL PROCEED AND PASS WEZA JUNCTION PROCEED AND TURN RIGHT JOIN MURCHISON PROCEED AND CROSS STOP STREET, CROSS MUSGRAVE STREET PROCEED AND TURN LEFT JOIN FIELD STREET TO HARDING TAXI RANK AND RETURN ON THE SAME ROUTE. NB:THERE ARE PICK UPS AND DROP OFFS ALONG THE WAY.
12.12	320AIL22068T10047058 - FROM:UMZIMKULU RIVERSIDE TO DESTINATION:PIETERMARITZBURG FROM UMZIMKULU RIVERSIDE TAXI RANK JOIN T8 ROAL PROCEED AND PASS CREIGHTON PROCEED AND JOIN R619 PROCEED AND JOIN PASS RICHMOND PROCEED AND JOIN ALEXANDER ROAD PROCEED AND TURN LEFT JOIN CHIEF ALBERT LUTHUL ISTREET TURN LANGALIBALELE STREET TURN LEFT JOIN BOSCHOFF STREET TURN LEFT TO PIETERMARIZBURG TAXI RANK AND RETURN ON THE SAME ROUTE.
12.13	320ALI.2206LS10047060 - FROM UMZIMKULU RIVERSIDE TO DESTINATION: DURBAN FROM UMZIMKULU RIVERSIDE TAXI RANK JOIN TO PROCEED PASS CREIGHTON AND JOIN R612 TURN RIGHT PROCEED PASS RICHMOND PROCEED AND TURN LEFT JOIN THE PROCEED PASS RICHMOND PROCEED AND TURN LEFT TO BICHMOND ROAD DROP-OFF AND PROCEED AND TURN LEFT TO RICHMOND ROAD DROP-OFF AND PROCEED TURN RIGHT TO CROMPTON ROAD, TURN LEFT TO MI3 PROCEED TO JOIN N3 PROCEED TURN RIGHT TO BEREA ROAD AND TURN LEFT JOIN WEST STREET TURN LEFT TO DURBAN THEATRE LANE AND RETURN ON THE SAME ROUTE. NB.THERE ARE DROP - OFFS ALONG THE WAY.
12.14	320AIL3100LL00047052 - UMZIMKULU(RIVERSIDE) TO DESTINATION: UMZIMKULU TAXI RANK FROM UMZIMKULU RIVERSIDE TAXI RANK JOIN T8 ROAD PROCEED AND PASS MALENE SAW MILL PROCEED AND CROSS NGWANGWANE BRIDGE PROCEED AND PASS SANYONGWANA HIGH SCHOOL PROCEED AND CROSS UMZIMKULU BRIDGE PROCEED PASS MONDI, CREIGHTON PROCEED TURN RIGHT JOIN T52 PROCEED AND PASS MAHEHLE LOCATION PROCEED AND PASS NCOMANI HIGH SCHOOL PROCEED AND TURN RIGHT TO JOIN R56 AND TURN RIGHT TO UMZIMKULU TAXI RANK AND RETURN ON THE SAME ROUTE.
12.15	320AIL31000500047053 - UMZIMKULU (RIVERSIDE) TO DESTINATION:IXOPO FROM UMZIMKULU RIVERS TAXI RANK JOIN T8 ROAD PROCEED AND PASS MALENGE SAW MILL PROCEED AND CROSS NGWANGWANE BRIDGE PROCEED AND PASS SONYONGWANA HIGH SCHOOL PROCEED AND CROSS UMZIMKULU BRIDGE PROCEED AND PASS MONDI PROCEED AND PASS CREIGHTON PROCEED AND PASS MEALIES FACTORY JOIN R612 PROCEED AND PASS TREATED TIMBER PROCEED AND PASS ESKOM PROCEED CLOVER SA PROCEED AND TURN RIGHT JOIN MARGARET ROAD AND TURN LEFT TO IXOPO TAXI RANK AND RETURN ON THE SAME ROUTE.NB:THERE ARE PICK-UPS AND DROP-OFFS ALONG THE WAY.



LGKZNG13-2022-JUN REGION: ALL

1)	Application Number: APP0140363	2)	Gazette Number: LGKZNG13-2022-JUN
3)	Applicant: M STEPHEN ID NO. 6403180219081 Association: DOLPHIN COAST TAXI OWNERS ASSOCIATION	4)	Applicant Address: HSE NO 18 VELANI TOWNSHIP ETETE 4450
5)	Existing Licence Holder: RR STEPHEN ID NO. 6801075605084	6)	Existing Licence Holder Address: PO BOX 362 UMHLALI KWA ZULU NATAL 4390
7)	Type of application: DECEASED TRANSFER AND NEW OPERATING LICENCE	8)	Operating Licence Number: LGKZN0903000108
9)	Vehicle Type: MINIBUS	10)	1 X 13 (SEATED) + 0 (STANDING)
11)	Region: ILEMBE		
12.1	2100JU2206LS10047557 - SHAKASKRAAL - TONGAAT BALLITO VIA SHAKASKRAAL TO TONGAAT FROM BALLITO BUSINESS PARK TAXI RANK (PICK UP PASSENGERS) JOIN RI02 SHAKASKRAAL (PICKING UP AND DROPPING OFF) UMHLALI,SHAKAHEAD,COMPENSATION AND FRASERS AND DROPPING OFF IN TOWN CENTRE AT TONGAAT TAXI RANK AND RETURN ALONG SAME ROUTE TO FRASERS,SHAKASHEAD,COMPENSATION,UMHLALI, SHAKASKRAAL AND FINALLY TO BALLITO BUSINESS PARK TAXI RANK.		
12.2	2206LS2206LS00047558 - BALLITO TO TONGAAT FROM BALLITO BUSINESS PARK, NORTH ALONG N2,MR474,SHEFFIELD DRIVE, OCEAN DRIVE, DOLPHIN CRESCENT, COMPENSATION BEACH ROAD, BALLITO DRIVE,M4 SOUTH, ZIMBALI(PICK AND DROP) AND FINALLY ALONG WATSON HIGHWAY TO TONGAAT TOWN CENTRE FOR DROP OFF AND RETURN ALONG THE SAME ROUTE.		
12.3	2206LS2206LS00047564 - BALLITO TO DRIEFONTEIN		
	FROM BALLITO BUSINESS PARK TAXI RANK, PICK UP, SHAKASKRAAL TAXI RANK TO DRIEFONTEIN (DROP OFF AND PICK UP) AND RETURN ALONG SAME ROUTE TO BALLITO BUSINESS PARK TAXI RANK.		
12.4	2206LS22027Q10047560 - BALLITO TO STANGER FROM BALLITO BUSINESS PARK TAXI RANK (PICK & DROP), ZIMBALI ENTRANCE, BALIITO DRIVE, COMPENSATION BEACH ROAD, DOLPHIN CRESCENT, OCEAN DRIVE, SHEFFIELD DRIVE,MR74,N2 TO SHAKA'S HEAD,R102,UMHLALI VILLAGE,R102 TO SHAKA KRAAL, NKOBONGO TOWNSHIP, GLENDALE,R102 TO ETETE TOWNSHIP, SHAVIN'S TRANING STORE, R102 TO STANGER TOWN CENTRE AND RETURN ALONG SAME ROUTE TO BALLITO BUSINESS PARK TAXI RANK.		
12.5	2206LS2206LS00047561 - BALLITO TO DURBAN FROM BALLITO BUSINESS PARK TAXI RANK,PICK UP,ALONG M4 SOUTH,ZIMBALI (PICK UP) TO DURBAN CITY CENTRE PICK UP AND RETURN ALONG SAME ROUTE TO BALLITO BUSINESS PARK.		



LGKZNG13-2022-JUN

REGION: ALL

1) Application Number: APP0140282

Applicant: RR FERREIRA ID NO. 7008025815081 Association: NOT AVAILABLE 3)

Existing Licence Holder: NOT APPLICABLE ID NO. NOT APPLICABLE 5)

Type of application: NEW OPERATING LICENCE 7)

Vehicle Type: OTHER

11) Region: KING CETSHWAYO

Gazette Number: LGKZNG13-2022-JUN 2)

Applicant Address: 4) P O BOX 1245 ESIKHAWINI 3880

Existing Licence Holder Address: NOT APPLICABLE 6)

Operating Licence Number: NOTAVAILABLE 8)

1 X 0 (SEATED) 10)

KZPRERC2870187 - SCHOLARS AND THEIR PERSONAL EFFECTS:
FERREIRA RESIDENCE, MKHWANAZI SOUTH AREA TO MZINGWENYA PRIMARY SCHOOL
THE VEHICLE STARTS AT HOME FERREIRA RESIDENCE, MKHWANAZI SOUTH AREA AND TURN LEFT TO UNNAMED ROAD PROCEED STRAIGHT AND
JOIN THE MAIN ROAD P744 PROCEED STRAIGHT AND TURN RIGHT TO UNIVEZANE STREET AND PICK UP2 LEARNERS AT HOUSE NO.1579 U-TURN
AND TURN LEFT TO MHLANKOSI STREET AND PICK UP4 LEARNERS AT HOUSE NO.1402, U-TURN AND TURN LEFT TO MTHATHWANE STREET AND PICK
UP 2 LEARNERS AT HOUSE NO.1364, U-TURN AND TURN LEFT TO MSOADANE STREET AND PICK UP2 LEARNERS AT HOUSE NO.1210, U-TURN TO
UNNYOZANE STREET PROCEED STRAIGHT AND TURN LEFT TO MSORGE STREET AND PICK UP2 LEARNERS AT HOUSE NO.1873, U-TURN TO UMDONI
ROAD AND TURN LEFT TO NTSHONA PROCEED STRAIGHT AND TURN RIGHT TO IMPALA STREET THEN RIGHT IMBABALA STREET AND DROP OFF
LEARNERS AT MZINGWENYA PRIMARY SCHOOL.
I THE PARK THE VEHICLE NEXT TO SCHOOL AND WAIT FOR SCHOOL DEPARTURE, I USE THE SAME ROUTE TO DROP OFF ALL LEARNERS AT THEIR
HOMES.



LGKZNG13-2022-JUN

REGION: ALL

Application Number: APP0140275 1)

Applicant: B NGOBESE 3) ID NO. 7602160469082 Association: NOT AVAILABLE

Existing Licence Holder: NOT APPLICABLE ID NO. NOT APPLICABLE 5)

Type of application: NEW OPERATING LICENCE

Vehicle Type: OTHER

Region: KING CETSHWAYO 11)

Gazette Number: LGKZNG13-2022-JUN 2)

Applicant Address: 4) P O BOX 7826 ESIKHAWINI 3887

Existing Licence Holder Address: NOT APPLICABLE 6)

Operating Licence Number: NOTAVAILABLE 8)

1 X 0 (SEATED) 10)

Region: KING CETSHWAYO

KZPRERC2870334 - SCHOLARS AND THEIR PERSONAL EFFECTS:
HOUSE NO.22 WARD 22, NSIMBINI AREA TO IKHWEZI PRE-SCHOOL
THE VEHICLE STARTS AT HOME HOUSE NO.22 WARD 22, NSIMBINI AREA I GO STRAIGHT TO MAIN ROAD MDLELE MPUMA ROAD, I TURN TO MDLEBE
MPUMA ROAD AND GO STRAIGHT AND TURN LEFT TO IMPALA STREET, I GO STRAIGHT AND TURN TO NYALA STREET, I GO STRAIGHT AND TURN LEFT
TO ISAMABANE STREET, I PICK UP1 CHILD FROM HOUSE NO.12536 AND PROCEED WITH ISAMBANE STREET THEN I TURN LEFT TO INYALA STREET
AND THEN I TURN RIGHT STILL IN NYALA STREET, I TURN TO INKAKHA STREET AND GO STRAIGHT AND TURN LEFT TO INYALA STREET THEN TURN
LEFT TO IDJUBE STREET I PICK I CHILD FROM NO.J281 AND TURN BACK TO IMPALA STREET AND TURN LEFT TO INFALA STREET, I GO
STRAIGHT THEN I TURN TO MDLEBE NTSHONA ROAD I GO STRAIGHT AND CROSS THE TAPFIC LIGHT AND TURN LEFT TO INFALA STREET, I GO
STRAIGHT THEN I TURN TO MDLEBE NTSHONA ROAD I GO STRAIGHT AND CROSS THE TAPFIC LIGHT AND TURN LEFT TO INFALA STREET, I GO
STRAIGHT SHOW HOUSE NO.HSR. I GO STRAIGHT TO HOKOZANI ROAD THEN I TURN RIGHT TO INTAK STREET AND THEN I TURN LEFT TO INGELE STREET
IPICK I CHILD FROM HOUSE NO.HSR. I GO STRAIGHT I OHOUSE NO.HSP I PICK I PI CHILD AND I HOUSE NO.H 122 I PICK UP I CHILD AND LIAN THEN I TURN BACK TO INTAKE STREET,
I TURN RIGHT TO INTAKE STREET, I GO STRAIGHT THEN TURN RIGHT TO INGOUNGOULU STREET, AND I GO STRAIGHT THEN TURN RIGHT TO
INTOKOZO STREET AND I GO STRAIGHT THEN TURN LEFT TO MDLEBE MPUMA ROAD, I GO STRAIGHT AND I TURN LEFT TO SIGQIKISOMKHOVU
STREET AND TURN LEFT AGAIN TO INKANKANE STREET AND I TURN RIGHT TO USIBA STREET, I TURN RIGHT TO SIGQIKISOMKHOVU
STREET AND TURN RIGHT TO UMKHANYAKUDE STREET, FROM
HOUSE NO.H4012 I PICK UP 1 CHILD AND AND I STRAIGHT TO HOKOZA ROAD MOLEBE MPUMA ROAD AND I TURN RIGHT TO THOKOZA ROAD, I GO STRAIGHT THEN I TURN BACK TO MINN ROAD MOLEBE MPUMA ROAD AND I TURN RIGHT TO THOKOZA ROAD, I GO STRAIGHT THEN I TURN RIGHT TO INTOKOZO ROAD AND I GO STRAIGHT, I TURN RIGHT TO HOKOZA ROAD, I GO STRAIGHT THEN I TURN BACK TO

HOMES.

3)



GAZETTE

LGKZNG13-2022-JUN

REGION: ALL

1) Application Number: APP0140277

Applicant: ML ZUNGU ID NO. 6612045760085 Association: NOT AVAILABLE

Existing Licence Holder: NOT APPLICABLE ID NO. NOT APPLICABLE 5)

Type of application: NEW OPERATING LICENCE 7)

Vehicle Type: OTHER

11) Region: ZULULAND

Gazette Number: LGKZNG13-2022-JUN 2) Applicant Address: 4)

P O BOX 13 NONGOMA 3956

Existing Licence Holder Address: NOT APPLICABLE 6)

Operating Licence Number: NOTAVAILABLE 8)

1 X 0 (SEATED) 10)

KZPRERC2870628 - SCHOLARS AND THEIR PERSONAL EFFECTS:

ZUNGU RESIDENCE, DABHAZI AREA TO EFEFE CP SCHOOL

THE VEHICLE START AT HOME ZUNGU RESIDENCE AT DABHAZI AREA TURN LEFT TO UNNAMED ROAD PROCEED STRAIGHT PICK UP LEARNERS AT

MZOBE RESIDENCE PROCEED STRAIGHT THEN TURN LEFT TO UNNAMED ROAD AND PICK UP 3 LEARNERS AT MOLETSHE RESIDENCE PROCEED

STRAIGHT TO T-JUNCTION THEN TURN LEFT PROCEED STRAIGHT AND PASS OSINGISINGINI AREA AND PASS NKOSINATHI CRECHE PROCEED

STRAIGHT AND PICK UP 4 LEARNERS AT MATHE RESIDENCE THEN MAKE A U-TURN PROCEED STRAIGHT AND PICK UP 8 LEARNERS AT MZOLO

RESIDENCE THEN PROCEED STRAIGHT TO LINDIZWE AREA AND PICK UP 8 LEARNERS AT GABELA RESIDENCE THEN PROCEED STRAIGHT TO KING DINI

ZULU HIGHWAY PROCEED STRAIGHT PASS CALTEX GARAGE PROCEED TO T-JUNCTION AND TURN LEFT TO BIS PROCEED STRAIGHT PASS

BENEDICION HOSPITAL THEN PROCEED STRAIGHT AND TURN LEFT TO UNNAMED ROAD PROCEED AND TURN LEFT TO EFFEF CP SCHOOL AND DROP

OFF ALL LEARNERS.

I THEN PARK THE VEHICLE AT THE SCHOOL PARKING AREA AND WAIT FOR SCHOOL DEPARTURE, I USE THE SAME ROUTE TO DROP OFF ALL

LEARNERS AT THEIR HOMES.

LEARNERS AT THEIR HOMES



LGKZNG13-2022-JUN

REGION: ALL

Application Number: APP0140284 1)

Applicant: SPR MAGWAZA 3) ID NO. 9106116119088 Association: NOT AVAILABLE

Existing Licence Holder: NOT APPLICABLE ID NO. NOT APPLICABLE 5)

Type of application: NEW OPERATING LICENCE

Vehicle Type: OTHER

11) Region: ZULULAND

Gazette Number: LGKZNG13-2022-JUN 2)

Applicant Address: 4) P O BOX 11569 ULUNDI 3838

Existing Licence Holder Address: NOT APPLICABLE 6)

Operating Licence Number: NOTAVAILABLE 8)

1 X 0 (SEATED) 10)

IZZPERC2870530 - SCHOLARS AND THEIR PERSONAL EFFECTS:
MAGWAZA RESIDENCE, MBHOSHONGWENI AREA TO MBHASOBHENI PRIMARY SCHOOL
THE VEHICLE STARTS AT MAGWAZA RESIDENCE AT MBHOSHONGWENI AREA PICK UP LEARNERS AND TURN LEFT TO UMUJO STREET PROCEED
STRAIGHT THEN TAKE LEFT TO JOIN KING CETSHWAYO HIGHWAY THEN PROCEED STRAIGHT TURN LEFT TO UNNAMED ROAD TO L SECTION
PROCEED STRAIGHT AND PICK UP 4 LEARNERS AT MBATHA RESIDENCE PROCEED STRAIGHT THEN TASS KWAMAYONI TUCK SHOP TURN RIGHT PICK UP
LEARNERS AT MOKOENA RESIDENCE PROCEED STRAIGHT AND PICK UP 2 LEARNERS AT ZULU RESIDENCE THEN TURN RIGHT TO JOIN KING
CETSHWAYO HIGHWAY AND PROCEED STRAIGHT THEN PICK UP3 LEARNERS AT MINAMADU RESIDENCE PROCEED STRAIGHT AND PICK UP3
LEARNERS AT DLAMINI RESIDENCE THEN PROCEED STRAIGHT THEN REACH NAUMALO CRÉCHE TURN LEFT AND PICK UP3 LEARNERS AT NAUMALO
RESIDENCE MAKE A U-TURN PROCEED THEN TURN LEFT TO KING CETSHWAYO HIGHWAY AND PROCEED STRAIGHT TURN RIGHT TO JOIN DIN 39 ROAD
PROCEED STRAIGHT TURN RIGHT TO JOIN MNYAMANA ROAD AND PROCEED STRAIGHT REACH INKONKONI STREET TURN RIGHT TO GABANGAYE
PRIMARY SCHOOL AND DROP OF TO LEARNERS MAKE A U-TURN PROCEED AT T-JUNCTION TURN LEFT TO INKONKONI STREET PROCEED STRAIGHT
TURN RIGHT TO JOIN UDLAMBEDLU CRESCENT PROCEED STRAIGHT TURN RIGHT TO JOIN WOMBE STREET PROCEED STRAIGHT THEN TURN RIGHT
TO MFOLOZI STREET PROCEED THEN TURN LEFT TO JOIN UNNAMED ROAD PROCEED STRAIGHT AT CROSS ROADS TURN RIGHT TO JOIN KING
DINIZULU HIGHWAY PROCEED AND PASS SHELL PETROL STATION PROCEED STRAIGHT PASS DEPARTMENT OF LABOUR CENTRE ULUNDI PROCEED
STRAIGHT TURN RIGHT TO JOIN UNNAMED ROAD PROCEED STRAIGHT PASS DEPARTMENT OF LABOUR CENTRE ULUNDI PROCEED
STRAIGHT TURN RIGHT TO JOIN UNNAMED ROAD PROCEED STRAIGHT PASS DEPARTMENT OF LABOUR CENTRE ULUNDI PROCEED
STRAIGHT TURN RIGHT TO JOIN UNNAMED ROAD PROCEED STRAIGHT PASS DEPARTMENT OF LABOUR CENTRE ULUNDI PROCEED
STRAIGHT TURN RIGHT TO JOIN UNNAMED ROAD PROCEED STRAIGHT PASS DEPARTMENT OF LABOUR CENTRE ULUNDI PROCEED
STRAIGHT TURN RIGHT TO JOIN UNNAMED ROAD PROCEED STRAIGHT PASS SE

THEN PARK THE VEHICLE WAIT FOR SCHOOL DEPARTURE. I USE SAME ROUTE TO PICK UP AND DROP OFF ALL THE LEARNERS AT THEIR HOMES.



GAZETTE

LGKZNG13-2022-JUN

REGION: ALL

	Province of RwaZulu-Natal			
1)	Application Number: APP0140467	2)	Gazette Number: LGKZNG13-2022-JUN	
3)	Applicant: N KHANYEZA ID NO. 5008020663082 Association: NQETHO TAXI OWNERS ASSOCIATION	4)	Applicant Address: 030756 VIKA ROAD KWANGCOLOSI HILCERST 3610	
5)	Existing Licence Holder: SM KHANYEZA ID NO. 4706055635088	6)	Existing Licence Holder Address: P O BOX 3409 HILLCREST KWAZULU NATAL	
			3409	
7)	Type of application: RENEWAL AND DECEASED TRANSFER	8)	Operating Licence Number: LGKZN1503000001	
9)	Vehicle Type: MINIBUS	10)	1 X 13 (SEATED) + 0 (STANDING)	
11)	Region: DURBAN WEST			
12.1	2206RK2206RK00052162 - TWIN TO PINETOWN.			
	FROM TWIN ROAD BECOMING FISCHER ROAD, THEN TURN RIGHT TO INANDA ROAD TOWARDS HILLCREST TAXI RANK AND DROP, TURN LEFT TO RO3 OLD MAIN ROAD, LEFT INTO M13 PASS EMBERTON, GILLITS, MAYTIME, KLOOF, LEFT INTO OLD MAIN ROAD, TURN RIGHT TO ANDERSON ROAD TAXI RANK PINETOWN AND RETURN ALONG THE SAME ROUTE IN REVERSE.			
12.2	2206RK2206RK00052163 - KWANGCOLOSI TO DURBAN			
	FROM NGWELE ROAD TAXI RANK BECOMING FISHER ROAD, THEN TURN RIGHT TO INANDA ROAD TOWARDS HILLCREST TAXI RANK AND DROP, TURN LEFT TO R103 OLD MAIN ROAD, LEFT INTO M13,LEFT INTO N3, LEFT INTO SPINE ROAD,DROP OFF ONLY AT CALTEX GARAGE OPPOSITE PAVILLION SHOPPING CENTRE, BACK INTO N3, LEFT INTO BEREA ROAD NORTH, INTO OLD DUTCH ROAD DROP AND PICK UP, AND RETURN ALONG THE SAME ROUTE IN RESERVE.			
	CONDITION/RESTRICTION:-RANK PERMITS FOR THE ABOVE ROUTE TO	BE SUBMIT	TED BY EACH MEMBER.	
12.3	2206RK2206RK00052164 - KWANGCOLOSI/NQETHO TO DURBAN.			
	FROM NGWELE ROAD TAXI RANK BECOMING FISCHER ROAD, THEN TU TURN LEFT TO R103 OLD MAIN LEFT INTO M13, LEFT INTO N3, LEFT INTO SHOPPING CENTRE, BACK INTO N3, LEFT INTO BEREA ROAD NORTH, IF ROUTE IN RESERVE.	SPINE ROA	AD, DROP OFF ONLY AT CALTEX GARAGE OPPOSITE PAVILLION	
	CONDITION/RESTRICTION:-RANK PERMITS FOR THE ABOVE ROUTE TO	BE SUBMIT	TED BY EACH MEMBER.	
12.4	21004R2206RK00049725 - KWANGCOLISI/NQETHO TO PINETOWN			
	FROM NGWELE ROAD BECOMING FISCHER ROAD, THEN TURN RIGHT I R103 OLD MAIN ROAD, LEFT INTO M13 PASS EMBERTON, GILLITTS, MA TAXI RANK PINETOWN AND RETURN ALONG THE SAME ROUTE IN REVI	YTIME, KLO		
12.5	21004R2206PE00049726 - NQETHO TO WATERFALL			

FROM NGWELE ROAD BECOMING FISHER ROAD, TURN RIGHT INTO BRAKENHILL ROAD PICK AND DROP, TURN RIGHT AGAIN INTO INANDA ROAD TO WATERFALL TAXI RANK ON INANDA ROAD, DROP AND PICK UP, AND RETURN ALONG THE SAME ROUTE IN REVERSE.



LGKZNG13-2022-JUN

REGION: ALL

Operating Licence Number: LGKZN0403001805

Gazette Number: LGKZNG13-2022-JUN

Existing Licence Holder Address:

1 X 15 (SEATED) + 0 (STANDING)

Applicant Address:

26 GILBERT ROAD BISLEY

PIETERMARITZBURG

16 BAKER ROAD

PRESBURY **PMBURG** 3201

3201

Application Number: APP0140470 1)

Applicant: M MBELE 3) ID NO 5609295762085

Association: WILLOWFONTEIN TAXI ASSOCIATION

Existing Licence Holder: CT NGWENYA 5)

ID NO. 7612315748082

7) Type of application: RENEWAL AND DECEASED TRANSFER

Vehicle Type: MINIBUS 9) Region: UMGUNGUNDLOVU 11)

22068T22068T00137067 - WILLOWFONTEIN TO SLATTER STREET - PMB

KWANDLOVU

RWANDLOVO
INBOUND
FROM (ORIGIN): WILLOWFONTEIN TAXI TERMINUS-WILLOWFONTEIN/Z356 (KPE0061)
TO (DESTINATION): SLATTER STREET TAXI TERMINAL (KP©023)
ROUTE: WILLOWFONTEIN,N48,UNNAMED ROAD,UNNAMED ROADN48, WILLOWFONTEIN, F.J.SITHOLE. SUTHERLAND MOSES MABHIDA (EDENDALE),
TO STREET PARTIES PETIEF PIFTERMARITZ SLATTER.

2)

4)

6)

10)

FROM (ORIGIN): SLATTER STREET TAXI TERMINAL (KPC0023)

TO (DESTINATION): WILLOWFONTEIN TAXI TERMINUS-WILLOWFONTEIN/Z356 (KPE0061)
ROUTE: PIETERITZ, PINE, MOSES MABHIDA (EDENDALE, SUTHERLANS, F.J.SITHOLE, WILLWOFONTEIN.

ALTERNATIVE ROUTING: OUTBOUND A: PIETERMARITZ, WEST STREET BUS/TAXI STATION, WEST, JABU NDLOVU (LOOP)MOSES MABHIDA (EDENDALE), SUTHERLAND, F.J.SITHOLE, WILLOWFONTEIN

MILEOW ONLINE.

BPIETERMARIZ, WEST STREET BUS/TAXI STATION, WEST BURGER, MOSES MABHIDA (EDENDALE SUTHERLAND, F.J.SITHOLE WILLOWFONTEIN C: PIETERMARITZ, WEST STREET BUS/TAXI STATION, WEST PRINCE ALFRED, CAMPSDRIFT, MOSES MABHIDA (EDENDALE) SUTHERLAND, F.J.SITHOLE WILLOWFONTEIN

RESTRICTIONS: ALONG WILLOWFONTEIN ROAD AND F.J. SITHOLE ROAD (FROM N10 TO SUNDERLAND ROAD), ONLY OFF-LOADING OF PASSENGERS IS PERMITTED. THE LOADING OF PASSENGERS ALONG THIS SECTION OF THE ROUTE IS NOT PERMITTED. SPECIAL CONDITIONS: DISPUTES AGAINST WILLOWFONTEIN TAXI ASSOCIATION:NONE.

12.2 22068T22068T00137068 - WILLOWFONTEIN TO SLATTER STREET - PMB

FROM (ORIGIN): WILLOWFONTEIN TAXI TERMINUS - WILLOWFONTEIN/ Z356 (KPE0061)

TO: (DESTINATION): SLATTER STREET TAXI TERMINAL (KP@023) ROUTE: WILLOWFONTEIN, Z211 RETURN Z211, WILLOWFONTEIN, F.J.SITHOLE, SUTHERLAND, MOSES MABHIDA (EDENDALE), LANGALIBALELE (LONGMAKERT), RETIEF, PIETERMARITZ, SLATTER. OUTBOUND: FROM (ORIGIN): SLATTER STREET TAXI TERMINAL (KP@023)

FROM (ORIGIN): SLATTER ST HEET TAX TEMBINAL (RP0023)
TO (DESTINATION): WILLOWFONTEIN TAXI TEMBINAL (RP0023)
TO (DESTINATION): WILLOWFONTEIN TAXI RANK TERMINUS - WILLOWFONTEIN/Z356 (KPE0061) ROUTE: PIETERMARITZ, PINE, MOSES MABHIDA (EDENDALE), SUTHERLAND, F.J. SITHOLE, WILLOWFONTEIN.
ALTERNATIVE ROUTING:
OUTBOUND
A: PIETERMARITZ, WEST STREET BUS/TAXI STATION, WEST, JABU NDLOVU (LOOP), MOSES MABHIDA (EDENDALE), SUTHERLAND, F.J.SITHOLE,
WILLOWFONTEIN.

WILLOWFONTEIN

WILLOWFONTEIN.

B: PIETERMARITZ, WEST STREET BUS/TAXI STATION, WEST, BURGER, MOSES MABHIDA (EDENDALE), SUTHERLAND, F.J.SITHOLE, WILLOWFONTEIN.

C: PIETERMARITZ, WEST STREET BUS/TAXI STATION, WEST, PRINCE ALFRED, CAMPDRIFTT, MOSES MABHIDA (EDENDALE) SUTHERLAND

F.J.SITHOLE, WILLOWFONTEIN.

RESTRICTIONS:
ALONG WILLOWFONTEIN ROAD AND F.J.SITHOLE AND F.J.SITHOLE ROAD (FROM NO TO SUTHERLAND ROAD), ONLY OFF-LOADING OF PASSENGERS IS PERMITTED. THE LOADING OF PASSENGERS ALONG THIS SECTION OF THE ROUTE IS NOT PERMITTED.

12.3 22068T22068T00137069 - WILLOWFONTEIN TO SLATTER STREET - PMB

TOMU

INBOUND:
FROM (ORIGIN): WILLOWFONTEIN TAXI TERMINUS - WILLOWFONTEIN/Z356 (KPE0061)
TO (DESTINATION): SLATTER STREET TAXI TERMINAL (KPQ023) ROUTE: Z356, Z371, Z381, V359, Z356, WILLOWFONTEIN, F.J.SITHOLE, SUTHERLAND, MOSES MABHIDA (EDENDALE), LANGALIBALELE (LONGMARKET), RETIEF, PIETERMARITZ, SLATTER

MOSES MABHIDA (EDENDALE), LANGALIDALELE (LONGWARIACT), TIETET, TIETET,

ALTERNATIVE ROUTING

ACTERINATIVE ACOTING.
OUTBOUND
A: PIETERMARITZ, WEST, STREET BUS/ TAXI STATION, WEST, JABU NDLOVU (LOOP) MOSES MABHIDA (EDENDALE), SUTHERLAND, F.J.SITHOLE
WILLOWFONTEIN

B: PIETERAMRITZ, WEST STREET BUS/ TAXI STATION, WEST BURGER, MOSES MABHIDA (EDENDALE), SUTHERLAND, F.J.SITHOLE, WILLOWFONTEIN 5. IEEEMARITZ, WEST STREET BUS/ TAXI STATION, WEST, PRINCE ALFRED, CAMPDRIFT, MOSES MABHIDA (EDENDALE) SUTHERLAND, F.J.SITHOLE. WILLOWFONTEIN

RESTRICTIONS: ALONG WILLOWFONTEIN ROAD AND F.J.SITHOLE ROAD (FROM N10 TO SUNTHERLAND ROAD) ONLY OFF-LOADING OF PASSENGERS IS PERMITTED. THE LOADING OF PASSENGERS ALONG THIS SECTION OF THE ROUTE IS NOT PERMITTED.



GAZETTE LGKZNG13-2022-JUN

REGION: ALL

12.4 22068T22068T00137070 - WILLOWFONTEIN TO SLATTER STREET - PMB

INBOUND.

WILLOWFONTEIN TAXI TERMINUS / 2356 (KPE0061) TO SLATTER STREET.
FROM WILLOWFONTEIN TAXI TERMINUS N48, Z255,Z248, WILLOWFONTEIN, F.J.SITHOLE, SUNDERLAND, MOSES MABHIDA (EDENDALE),
LANGALIBALELE (LONGMARKET, RETIEF, PIETERMARITZ, SLATTER STREET.

FROM SLATTER STREET TAXI TERMINAL (KPC0023)ROUTE: PIETERMARITZ, PINE, MOSES MABHIDA (EDENDALE) SUTHERLAND, F.J.SITHOLE, WILLOWFONTEIN TAXI TERMINUS.

ALTERNATIVE ROUTING.

A. PIETERMARITZ, WEST STREET BUS/TAXI STATION, WEST, JABU NDLOVU, WEST, JABU NDLOVU(LOOP), MOSES MABHIDA (EDENDALE) SUNDERLAND F.J.SITHOLE, WILLOWFONTEIN, 2248, Z272, Z255, N48, WILLOWFONTEIN B. PIETERMARITZ, WEST STREET BUS / TAXI STATION, WEST BURGER, MOSES MABHIDA (EDENDALE, SUTHERLAND, F.J. SITHOLE, WILLOWFONTEIN, Z248, Z272, Z255, N48, WILLOWFONTEIN, Z48, Z272, Z255, N48, WILLOWFONTEIN, C. PIETERMARITZ, WEST STREET BUS/TAXI STATION, WEST, PRINCE ALFRED, CAMPSDRIFT, MOSES MABHIDA (EDENDALE)SUTHERLAND, F.J. SITHOLE

WILLOWFONTEIN.

RESTRICTIONS

ALONG WILLOWFONTEIN ROAD AND F.J. SITHOLE ROAD (FROM10H00 ON SUTHERLAND ROAD) ONLY OFF-LOADING OF PASSENGERS IS PERMITTED.THE LOADING OF PASSENGERS ALONG THIS SECTION OF THE ROUTE IS NOT PERMITTED. SPECIAL CONDITIONS: DISPUTES AGAINST WILLOWFONTEIN TAXI ASSOCIATION.

12.5 22068T22068T00137066 - WILLOWFONTEIN TO SLATTER STREET - PMB

KHUZWAYO

FROM WILLOWFONTEIN TAXI TERMINUS / Z356 (KPE0061) TO SLATTER STREET TAXI TERMINAL(KPC0023).

FROM WILLOWFONTEIN, Z248, Z290 RETURN Z290, Z248, WILLOWFONTEIN F.J. SITHOLE, SUTHERLAND, MOSES MABHIDA (EDENDALE) LANGALIBALELE (LONGMARKET) RETIEF, PIETERMARITZ, SLATTER.

OUTBOUND.

FROM SLATTER STREET TAXI TERMINAL(KPC0023) TO WILLOWFONTEIN TAXI TERMINUS / Z356 (KPE0061).

FROM SLATTER STREET, PIETERMARITZ, PINE, MOSES MABHIDA (EDENDALE) SUTHERLAND, F.J. SITHOLE, WILLOWFONTEIN.

ALTERNATIVE ROUTING.

OUTBOUND.

A. PIETERMARITZ, WEST STREET BUS/TAXI STATION, WEST, JABU NDLOVU (LOOP) MOSES MABHIDA (EDENDALE), SUNDERLAND,F.J. SITHOLE, WILLOWFONTEIN

WILLOWFONTEIN
B. PIETERMARITZ, WEST STREET BUS/TAXI STATION, WEST, BURGER, MOSES MABHIDA (EDENDALE), S UTHERLAND, F.J. SITHOLE, WILLOWFONTEIN
C. PIETERMARITZ, WEST STREET BUS/TAXI STATION, WEST, PRINCE ALFRED, CAMPDRIFT, MOSES MABHIDA (EDENDALE) SUTHERLAND. F.J.SITHOLE, WILLOWFONTEIN.

RESTRICTIONS: ALONG WILLOWFONTEIN ROAD AND F.J. SITHOLE ROAD (FROM10HOO ON SUTHERLAND ROAD), ONLY OFF LOADING OF PASSENGERS IS PERMITTED. THE LOADING OF PASSENGERS ALONG THIS SECTION OF THE ROUTE IS NOT PERMITTED. SPECIAL CONDITIONS: DISPUTES AGAINST WILLOWFONTEIN TAXI ASSOCIATION.



GAZETTE LGKZNG13-2022-JUN

REGION: ALL

1)	Application Number: APP0140485	2)	Gazette Number: LGKZNG13-2022-JUN			
3)	Applicant: ME NGCOBO ID NO. 6407105258082 Association: HIGHFLATS TAXI ASSOCIATION	4)	Applicant Address: PO BOX 45 HIGHFLATS KWA-ZULU NATAL 3306			
5)	Existing Licence Holder: NOT APPLICABLE ID NO. NOT APPLICABLE	6)	Existing Licence Holder Address: NOT APPLICABLE			
7)	Type of application: NEW OPERATING LICENCE	8)	Operating Licence Number: LGKZN0503000036			
9)	Vehicle Type: MINIBUS	10)	1 X 15 (SEATED) + 0 (STANDING)			
11)	Region: HARRY GWALA					
12.1	2100HE22066O10048952 - HIGHFLATS TO HLOKOZI FROM HIGHFLATS TAXI RANK INTO F612, TURN INTO AND ALONG P73 TO HLOKOZI TAXI RANK AND RETURN ALONG THE SAME ROUTE.					
12.2	2100HE21004R10048948 - HIGHFLATS TO DURBAN FROM HIGHFLATS TAXI RANK, TURN LEFT INTO 1612 AND PROCEED TO PARK RYNIE, LEFT INTO 162 AND PROCEED TO DURBAN, ENTERING DURBAN ALONG THE (M4) SOUTHERN FREEWAY, TURN LEFT INTO MOORE ROAD AND PROCEED TO RANK100A IN SYDNEY ROAD AND RETURN TO HIGHFLATS TAXI RANK AS FOLLOWS: FROM SYDNEY ROAD TAXI RANK, RIGHT INTO CANBERRA ROAD OR MC DONALD ROAD, RIGHT INTO GALE STREET AND PROCEED AS PER ROUTE1 IN THE OPPOSITE DIRECTION TO HIGHFLATS TAXI RANK.					
	SAME AS ROUTE 1 UP TO M4 THEN: LEFT INTO SMITH STREET OR LEFT INTO MOORE ROAD, RIGHT INTO WARWICK AVENUE, LEFT INTO ETNA LANE AND PROCEED TO ETNA ROAD TAXI RANK, AND RETURN SUBSTANTIALLY ALONG THE SAME ROUTES TO HIGHFLATS.					
12.3	, , , , , , , , , , , , , , , , , , , ,					
12.4	2100HE22069U10048950 - HIGHFLATS TO IXOPO FROM HIGHFLATS TAXI RANK INTO ALONG R612 TO IXOPO, LEFT INT HIGHFLATS TAXI RANK ALONG THE SAME ROUTE.	TO MAIN STREE	T TO THE IXOPO TAXI RANK IN MAIN STREET AND RETURN TO			
12.5	2100HE22066O10048951 - HIGHFLATS TO UMZINTO					
	FROM HIGHFLATS TAXI RANK, TURNS LEFT INTO R612 AND PROCEE	D TO UMZINTO	TAXI RANK AND RETURN ALONG THE SAME ROUTE.			
12.6	2100HE22066V10048953 - HIGHFLATS TO ST FAITHS.	HE22066V10048953 - HIGHFLATS TO ST FAITHS.				
	FROM HIGHFLATS TAXI RANK TO ST FAITHS TAXI RANK ALONG 188 A	AND RETURN.				



LGKZNG13-2022-JUN

REGION: ALL

1) Application Number: APP0140683

3) Applicant: JB NDLELA ID NO. 6808175647080 Association: NOT AVAILABLE

5) Existing Licence Holder: NOT APPLICABLE ID NO. NOT APPLICABLE

7) Type of application: NEW OPERATING LICENCE

9) Vehicle Type: MINIBUS

11) Region: UMGUNGUNDLOVU

2) Gazette Number: LGKZNG13-2022-JUN

4) Applicant Address: 1257 THEMBALIHLE EASTWOOD PIETERMARITZBURG 3201

6) Existing Licence Holder Address:

8) Operating Licence Number: NOTAVAILABLE

10) 1 X 15 (SEATED) + 0 (STANDING)

12.1 KZPRERC2870971 - SCHOLARS AND THEIR PERSONAL EFFECTS:
NO.1257 THEMBALIHLE LOCATION TO GLENWOOD PRIMARY SCHOOL
FROM HOUSE NO.1257 IN THE THEMBALIHLE LOCATION VIA STARLING ROAD, I PICK UP AT HOUSE NO1255, PROCEED ON STARLING ROAD I TURN
LEFT ONTO AN UNNAMED ROAD PICK UP AT HOUSE NO1256 AND U-TURN TOWARDS A LEFT INTO STARLING ROAD, PROCEED STRAIGHT, I TURN
RIGHT INTO AN UNNAMED ROAD TOWARDS MASAKHANE CRECHE, U-TURN AND PROCEED RIGHT TURN INTO STARLING ROAD, PROCEED ON
STARLING ROAD AND TURN RIGHT INTO KINGFISHER ROAD, I DROP OFF AT EASTWOOD PRIMARY SCHOOL, CONTINUE ON KINGFISHER ROAD
TOWARDS CHIEF MHLABUNZIMA ROAD, TURN LEFT INTO CHIEF MHLABUNZIMA ROAD, TURN RIGHT INTO BIRMINGHAM ROAD, PASS SHEFFIELD, TURN
RIGHT INTO NAVEN BLVD, DROP OFF AT PANORAMA PRIMARY SCHOOL, U -TURN ON NAVEN BLVD TOWARDS BERMINGHAM ROAD, TURN RIGHT INTO
CHIEF MHLABUNZIMA ROAD THEN TURN LEFT INTO BISHOPSTOWE ROAD AND PROCEED STRAIGHT, TURN RIGHT INTO
CHIEF MHLABUNZIMA ROAD THEN TURN LEFT INTO BISHOPSTOWE ROAD AND PROCEED STRAIGHT, TURN RIGHT INTO LES
VAN WYK DRIVE PASS ARABIAN ROAD, PALOMINO DRIVE, SHETLAND DRIVE, CALVARY DRIVE AND DROP-OFF AT GLENWOOD PRIMARY SCHOOL.
NB: LOCATION FOR POST SCHOOL DROP OFF IS THE SAME AS THE PICK-UP SPOTS (HOUSE1255, HOUSE 1256 AND MASAKHANE CRECHE).



LGKZNG13-2022-JUN

REGION: ALL

Application Number: APP0140737 1)

Applicant: B ZANGWA 3) ID NO 7309225926086

Association: SONQOBA SIMUNYE TAXI OWNERS ASSOCIATION

Existing Licence Holder: SW ZANGWA ID NO. 4702145568082 5)

Gazette Number: LGKZNG13-2022-JUN 2)

Applicant Address: 4) P O BOX 465 HARDING 4680

Existing Licence Holder Address: QOKWENI LOCATION 6)

STERKFONTEIN STERKFONTEIN EASTERN CAPE 8110

Type of application: DECEASED TRANSFER AND NEW OPERATING LICENCE

Vehicle Type: MINIBUS 9)

11) Region: NINGIZMU 2 8) Operating Licence Number: LKNKZN0129031

1 X 15 (SEATED) + 0 (STANDING) 10)

12.1 2206LS31001F10054814 - MARKET ROAD RANK 59 TO BIZANA

FROM DURBAN MARKET ROAD TURN INTO M4 SOUTH COAST AND PROCEED TO THE № SOUTH COAST BOUND FREEWAY. TRAVEL PAST DURBAN AIRPORT, AMANZIMTOTI, UMKOMAAS, SCOTTBURGH, SEZELA, HIBBERDENE AND PORT SHEPSTONE TURN INTO №1. TRAVEL PAST MARGATE AIRPORT, MARGATE, PORT EDWARD, UMTAMVUMA RIVER, MITCHEL BRIDGE, WILD COAST INTERNATIONAL HOLIDAY RESORT, SEA VIEW STORE (DRO PASSENGERS) GUMZANA OFF RAMP (DROP PASSENGERS), LUKHOLO (DROP PASSENGERS), REDOUBT (DROP PASSENGERS), NTLAKWE (DROP PASSENGERS), MAD TURN LEFT/RIGHT INTO BIZANA TAXI RANK (DROP PASSENGERS).

FROM BIZANA TAXI RANK PICK UP PASSENGERS TO DURBANS MARKET ROAD INTO R61 TOWARDS PORT EDWARD. TRAVEL PAST THE FOLLOWING FROM BIZANA TAXI RANK PICK UP PASSENGERS TO DURBANS MARKET ROAD INTO 161 TOWARDS PORT EDWARD. TRAVEL PAST THE FOLLOWING POINTS QOTYANA, NTLAKWE, REDOUBT, LUKHOLO, GUMZANA OFF RAMP, SEA VIEW STORE, WILD COAST SUN AND CROSS UMTAMVUNAS MITCHEL BRIDGE PORT EDWARD, MARGATE, MARGATE AIRPORT AND PORT SHEPSTONE TURN INTO 16 FREEWAY. TRAVEL PAST HIBBERDENE, SEZELA, SCOTTBURGH, UMKOMAAS, AMANZIMTOTI, DURBAN AIRPORT TURN LEFT AND DRIVE ALONG THE FOLLOWING DROP UP POINTS. TURN INTO JOYNER ROAD (ISIPINGO WEST) AT THE JUNCTION TURN LEFT INTO JEFFELS AND TURN RIGHT INTO WILCOX. AT THE NEXT ROBOT DRIVE PAST INTERSECTION WITH BALTEX AND PROCEED PAST ROBOT INTERSECTION WITH STROUDE INTO 7102 ISIPINGO RAIL. TURN LEFT INTO OLD MAIN ROAD TO REUNION. DRIVE TO ROBOT M30 UMLAZI AND TURN LEFT FOR ABOUT 100 METRES AND DROP PASSENGERS. TURN BACK INTO M30 AND PROCEED TO ROBOT NEXT TO GLEBELANDS HOSTEL (R102). DRIVE INTO M4 SOUTH COAST FREEWAY AND PROCEED TO MARKET ROAD.

2206LS31005O10054815 - DURBAN CBD TO FLAGSTAFF
FROM DURBAN'S MARKET ROAD TURN INTO M4 SOUTH COAST, PROCEED TO THE Nº SOUTH COAST BOUND FREEWAY. TRAVEL PAST DURBAN
AIRPORT, AMANZIMTOTI, UMKOMAAS, SCOTTBURGH, SEZELA, HIBBERDENE AND PORT SHEPSTONE TURN INTO Not. TRAVEL PAST MARGATE
AIRPORT, MARGATE, PORT EDWARD, UMTAMYUNA RIVER, MITCHEL BRIDGE, WILD COAST INTERNATIONAL HOLIDAY RESORT, SEA VIEW STORE (DRO
PASSENGERS) GUMZANA OFF RAMP (DROP PASSENGERS), LUKHOLO (DROP PASSENGERS), REDOUBT (DROP PASSENGERS), NTLAKWE (DROP
PASSENGERS), QOTYANA (DROP PASSENGERS) AND TURN LEFT/RIGHT INTO BIZANA TAXI RANK AND DROP PASSENGERS). VIA NOMLACU AND
LUDEKEHALT, MAGUSHENI (DROP PASSENGERS), NTLEZI HALT (DROP PASSENGERS), MARASHU (DROP PASSENGERS). SIGCAU TRAINING SCHOOL
(DROP PASSENGERS), ESIPHAOENI (DROP PASSENGERS), PROCEED AND TURN INTO FLAGSTAFF TAXI RANK AND DROP PASSENGERS. FROM
FLAGSTAFF RANK PICK UP PASSENGERS AND TURN INTO RET. PROCEED TO DURBAN TRAVELLING PAST THE FOLLOWING ESIPHANGENI, SIGCAU
TRAINING, MARASH, NTLENZI HALT. TRAVEL PAST BIZANA, REDOUBT STORE, GUNZANA OFF RAMP, WILD COAST SUN, UMTAMYUNK MITCHELS
BRIDGE, PORT EDWARD, MARGATE, MARGATE AIRPORT AND PORT SHEPSTONE TURN INTO NE FREEWAY. TRAVEL PAST HIBBERDENE, SEZELA,
SCOTTBURGH, UMKOMAAS, AMANZIMTOTI. TURN INTO JOYNER ROAD (ISIPINGO WEST) AT THE JUNCTION TURN LEFT INTO JEFFELS AND TURN RIGHT
INTO WILCOX. AT THE NEXT ROBOT DRIVE PAST INTERSECTION WITH BALTEX AND PROCEED PAST ROBOT INTERSECTION WITH STROUD INTO
OR102 ISIPINGO RAIL. TURN INTO OLD MAIN ROAD TO REUNION. DRIVE TO M30 UMLAZI AND TURN LEFT FOR ABOUT 100 METRES AND DROP
PASSENGERS. TURN BACK INTO M30 AND PROCEED TO ROBOT NEXT TO GLEBLANDS HOSTELS (R102). DRIVE INTO M4 SOUTH COAST FREEWAY AND
PROCEED TO MARKET ROAD. 12.2 2206LS31005O10054815 - DURBAN CBD TO FLAGSTAFF PROCEED TO MARKET ROAD

12.3 21004R22026D10054816 - MARKET ROAD RANK 59 TO HARDING.

FROM DURBANS MARKET ROAD TURN INTO M4 SOUTH COAST, PROCEED TO THE № SOUTH COAST BOUND FREEWAY. TRAVEL PAST DURBAN AIRPORT, AMANZIMTOTI, UMKOMAAS, SCOTTBURGH, SEZELA, HIBBERDENE AND PORT SHEPSTONE TURN INTO № PASS MARBURG, PADDOCK AND IZINGOLWENI TO HARDING.

FROM HARDING TAXI RANK PICK UP PASSENGERS AND TURN INTO Nº AND PROCEED ALONG SAME ROAD UP TO ISIPINGO. TURN INTO JOYNER ROAD (ISIPINGO WEST) AT THE JUNCTION TURN LEFT INTO JEFFELS AND TURN RIGHT INTO WILCOX. AT THE NEXT ROBOT DRIVE PAST INTERSECTION WITH BALTEX AND PROCEED PAST ROBOT INTERSECTION WITH STROUD INTO RIO2 ISIPINGO RAIL TURN LEFT INTO OLD MAIN ROAD TO REUNION. DRIVE TO ROBOT M30 UMLAZI AND TURN LEFT FOR ABOUT 100 METRES AND DROP PASSENGERS. TURN BACK INTO M30 AND PROCEED TO ROBOT NEXT TO GLEBLANDS HOSTELS (R102) DRIVE INTO SOUTH COAST ROAD, UMBILO R102, ROSSBURGH, CONGELA, KING EDWARD HOSPITAL, DALBRIDGE TURN INTO GLEE STREET AND PROCEED TO WEST STREET, TURN INTO WARWICK AVURE, TURN RIGHT INTO ALICE STREET, TURN LEFT INTO ALBERT, TURN RIGHT INTO UMNGENI, TURN INTO SOLDIERS WAY, TURN INTO LEOPOLD STREET AND INTO MARKET ROAD.

12.4 2206LS21008S10054817 - 4. MARKET ROAD RANK 59 TO IZINGOLWENI.

FROM DURBAN'S MARKET ROAD TURN INTO M4 SOUTH COAST, PROCEED TO THE N2 SOUTH COAST BOUND FREEWAY. TRAVEL PAST DURBAN AIRPORT, AMANZIMTOTI, UMKOMAAS, SCOTTBURGH, SEZELA, HIBBERDENE AND PORT SHEPSTONE TURN INTO N2 PASS MARBURG, PADDOCK AND TURN LEFT TO IZINGOLWENI RANK. FROM IZINGOLWENI TAXI RANK PICK UP PASSENGERS AND TURN INTO N2 AND PROCEED ALONG SAME ROAD UP O ISIPINGO, TURN INTO JOYNER ROAD (ISIPINGO WEST) AT THE JUNCTION TURN LEFT INTO JEFFELS AND TURN RIGHT INTO WILCOX. AT THE NEXT ROBOT DRIVE PAST INTERSECTION WITH BALTEX AND PROCEED PAST ROBOT INTERSECTION WITH STROUD INTO RO2 ISIPINGO RAIL. TURN LEFT INTO OLD MAIN ROAD TO REUNION. DRIVE TO ROBOT M30 UMILAZI AND TURN LEFT FOR ABOUT 100 METRES AND DROP PASSENGERS. TURN BACK INTO M30 AND PROCEED TO ROBOT NEXT TO GLEBLANDS HOSTELS (RIQ2) DRIVE INTO SOUTH COAST ROAD, UMBILO RIO2, ROSSBURGH, CONGELA, KING EDWARD HOSPITAL, DALBRIDGE TURN INTO GALE STREET AND PROCEED TO WEST STREET, TURN INTO WARWICK AVENUE, TURN RIGHT INTO ALICE STREET, TURN LEFT INTO ALBERT, TURN RIGHT INTO UMNGENI, TURN INTO SOLDIERS WAY, TURN INTO LEOPOLD STREET AND INTO MARKET ROAD.



LGKZNG13-2022-JUN **REGION: ALL**

12.5 2206LS22024E10054818 - 5. MARKET ROAD 59 TO KOKSTAD.

> FROM DURBAN'S MARKET ROAD TURN INTO M4 SOUTH COAST. PROCEED TO THE N2 SOUTH COAST BOUND FREEWAY. TRAVEL PAST DURBAN AIRPORT, AMANZIMTOTI, UMKOMAS, SCOTTEURGH, SEZELA, HIBBERDENE AND PORT SHEPSTONE TURN INTO ME PASS MARBURG, PADDOCK, IZINGOLWENI, HARDING AND TURN RIGHT INTO KOKSTAD.

FROM KOKSTAD TAXI RANK PICK UP PASSENGERS AND TURN INTO Nº AND PROCEED ALONG SAME ROAD UP TO ISIPINGO. TURN INTO JOYNER ROAD (ISIPINGO WEST) AT THE JUNCTION TURN LEFT INTO JEFFELS AND TURN RIGHT INTO WILCOX. AT THE NEXT ROBOT DRIVE PAST INTERSECTION WITH BALTEX AND PROCEED PAST ROBOT INTERSECTION WITH STROUD INTO RI02 ISIPINGO RAIL.TURN LEFT INTO OLD MAIN ROAD TO REUNION. DRIVE TO ROBOT MSO UMLAZI AND TURN LEFT FOR ABOUT 100 METRES AND DROP PASSENGERS.TURN BACK INTO MSO AND PROCEED TO ROBOT NEXT TO GLEBLANDS HOSTELS (R102) DRIVE INTO M4 SOUTH COAST FREEWAY AND PROCEED TO MARKET ROAD.

2206LS2100D510054819 - 6. MARKET ROAD 59 MATATIELE FROM DURBAN'S MARKET ROAD TURN INTO M4 SOUTH COAST, PROCEED TO THE № SOUTH COAST BOUND FREEWAY. TRAVEL PAST DURBAN AIRPORT, AMANZIMTOTI, UMKOMAAS, SCOTTBURGH, SEZELA, HIBBERDENE AND PORT SHEPSTONE TURN INTO № PASS MARBURG, PADDOCK, IZINGOLWENI, HARDING AND TURN RIGHT INTO KOKSTAD AND PROCEED TO MATATIELE TAXI RANK PICK UP PASSENGERS.

RETURN

TURN INTO N2 AND PROCEED ALONG SAME ROAD UP TO ISIPINGO. TURN INTO JOYNER ROAD (ISIPINGO WEST) AT THE JUNCTION TURN LEFT INTO JEFFELS AND TURN RIGHT INTO WILCOX. AT THE NEXT ROBOT DRIVE PAST INTERSECTION WITH BALTEX AND PROCEED PAST ROBOT INTERSECTION WITH STROUD INTO RIO2 ISIPINGO RAIL.TURN LEFT INTO OLD MAIN ROAD TO REUNION. DRIVE TO ROBOT M30 UMLAZI AND TURN LEFT FOR ABOUT 100 METRES AND DROP PASSENGERS.TURN BACK INTO M30 AND PROCEED TO ROBOT NEXT TO GLEBLANDS HOSTELS (RIO2) DRIVE INTO M4 SOUTH COAST FREEWAY AND PROCEED TO MARKET ROAD.

12.7 2206LS2100EI10054820 - DURBAN CBD TO MOUNT FRERE

> FROM DURBANS MARKET ROAD TURN INTO M4 SOUTH COAST, PROCEED TO THE № SOUTH COAST BOUND FREEWAY. TRAVEL PAST DURBAN AIRPORT, AMANZIMTOTI, UMKOMAAS, SCOTTBURGH, SEZELA, HIBBERDENE AND PORT SHEPSTONE TURN INTO № PAST MARBURG, PADDOCK, IZINGOLWENI, HARDING PROCEED ALONG № TO MOUNT AYLIFF. PAST SUGAR BUSH PAST RHODE THEN TO MOUNT FRERE RANK.

FROM MOUNT FRERE TAXI RANK PICK UP PASSENGERS AND TURN INTO № AND PROCEED ALONG SAME ROAD UP TO ISIPINGO, TURN INTO JOYNER ROAD (ISIPINGO WEST) AT THE JUNCTION TURN LEFT INTO JEFFELS AND TURN RIGHT INTO WILCOX. AT THE NEXT ROBOT DRIVE PAST INTERSECTION WITH BALTEX AND PROCEED PAST ROBOT INTERSECTION WITH STROUD INTO RIO2 ISIPINGO RAIL. TURN LEFT INTO OLD MAIN ROAD TO REUNION. DRIVE TO ROBOT M30 UMLAZI AND TURN LEFT FOR ABOUT 100 METRES AND DROP PASSENGERS. TURN BACK INTO M30 AND PROCEED TO ROBOT NEXT TO GLEBLANDS HOSTELS (R102) DRIVE INTO M4 SOUTH COAST FREEWAY AND PROCEED TO MARKET ROAD.

2206LS2100EG10054821 - DURBAN CBD TO MOUNT AYLIFF
FROM DURBAN'S MARKET ROAD TURN INTO M4 SOUTH COAST, PROCEED TO THE № SOUTH COAST BOUND FREEWAY. TRAVEL PAST DURBAN
AIRPORT, AMANZIMTOTI, UMKOMAAS, SCOTTBURGH, SEZELA, HIBBERDENE AND PORT SHEPSTONE TURN INTO № PASS MARBURG, PADDOCK, 12.8 IZINGOLWENI, HARDING PROCEED ALONG N2 TO MOUNT AYLIFF.

FROM MOUNT AYLIFF TAXI RANK PICK UP PASSENGERS AND TURN INTO 12 AND PROCEED ALONG SAME ROAD UP TO ISIPINGO. TURN INTO JOYNER ROAD (ISIPINGO WEST) AT THE JUNCTION TURN LEFT INTO JEFFELS AND TURN RIGHT INTO WILCOX. AT THE NEXT ROBOT DRIVE PAST INTERSECTION WITH BALTEX AND PROCEED PAST ROBOT INTERSECTION WITH STROUD INTO 18102 ISIPINGO RAIL. TURN LEFT INTO OLD MAIN ROAD TO REUNION. DRIVE TO ROBOT M30 UMLAZI AND TURN LEFT FOR ABOUT 100 METRES AND DROP PASSENGERS. TURN BACK INTO M30 AND PROCEED TO ROBOT NEXT TO GLEBLANDS HOSTELS (R102) DRIVE INTO M4 SOUTH COAST FREEWAY AND PROCEED TO MARKET ROAD.

12.9 2206LS3100LI10054824 - DURBAN CBD TO UMTATA

FROM DURBANS MARKET ROAD TURN INTO M4 SOUTH COAST, PROCEED TO THE № SOUTH COAST BOUND FREEWAY. TRAVEL PAST DURBAN AIRPORT, AMANZIMTOTI, UMKOMAAS, SCOTTBURGH, SEZELA, HIBBERDENE AND PORT SHEPSTONE TURN INTO № PASS MARBURG, PADDOCK, IZINGOLWENI, HARDING PROCEED ALONG № PASS MOUNT AYLIFF, MOUNT FRERE, QUMBU, TSOLO, AND INTO UMTATA.

FROM UMTATA TURN INTO JOYNER ROAD (ISIPINGO WEST) AT THE JUNCTION TURN LEFT INTO JEFFELS AND TURN RIGHT INTO WILCOX. AT THE NEX ROBDT TAXI RANK PICK UP PASSENGERS AND TURN INTO Nº PROCEEDS ALONG SAME ROAD UP TO ISIPINGO. DRIVE PAST INTERSECTION WITH BALTEX AND PROCEED PAST ROBOT INTERSECTION WITH STROUD INTO TRUS IPINGO RAIL. TURN LEFT INTO OLD MAIN ROAD TO REUNION. DRIVE TO ROBOT M30 UMLAZI AND TURN LEFT FOR ABOUT 100 METRES AND DROP PASSENGERS. TURN BACK INTO M30 AND PROCEED TO ROBOT NEXT TO GLEBLANDS HOSTELS (R102) DRIVE INTO M4 SOUTH COAST FREEWAY AND PROCEED TO MARKET ROAD.

2206LS3100FS10054826 - 10. MARKET ROAD 59 TO NTABANKULU RURAL

FROM DURBANS MARKET ROAD TURN INTO M4 SOUTH COAST, PROCEED TO THE N2 SOUTH COAST, BOUND FREEWAY, TRAVEL PAST DURBAN AIRPORT, AMANZIMTOTI, UMKOMAAS, SCOTTBURGH, SEZELA, HIBBERDENE AND PORT SHEPSTONE TURN INTO № PASS MARBURG, PADDOCK, IZINGOLWENI, HARDING PROCEED ALONG № PASS MOUNT AYLIFF, TURN LEFT AT SUGAR BUSH AND PROCEED TO TABANKULU. TAXI RANK.

RETURN

PICK UP PASSENGERS AND TURN INTO Nº AND PROCEED ALONG SAME ROAD UP TO ISIPINGO.TURN INTO JOYNER ROAD (ISIPINGO WEST) AT THE JUNCTION TURN LEFT INTO JEFFELS AND TURN RIGHT INTO WILCOX. AT THE REXT ROBOT DRIVE PAST INTERSECTION WITH BALTEX AND PROCEED PAST ROBOT INTERSECTION WITH STROUD INTO RIO2 SIPINGO RAIL. TURN LEFT INTO OLD MAIN ROAD TO REUNION. DRIVE TO ROBOT MS0 WILAZI AND TURN LEFT FOR ABOUT 100 METRES AND DROP PASSENGERS. TURN BACK INTO MS0 AND PROCEED TO ROBOT NEXT TO GLEBLANDS HOSTELS (R102) DRIVE INTO M4 SOUTH COAST FREEWAY AND PROCEED TO MARKET ROAD.



LGKZNG13-2022-JUN

REGION: ALL

12.11 2206LS2206LS00054829 - 11. MARKET ROAD 59 TO MZAMBIA.

FROM DURBANS MARKET ROAD TURN INTO M4 SOUTH COAST, PROCEED TO THE N2 SOUTH COAST BOUND FREEWAY. TRAVEL PAST DURBAN AIRPORT, AMANZIMTOTI, UMKOMAAS, SCOTTBURGH, SEZELA, HIBBERDENE AND PORT SHEPSTONE TURN INTO NG1. TRAVEL PASS MARGATE AIRPORT, PORT EDWARD, UMTAMVUNA RIVER, MITCHEL BRIDGE, WILD COAST INTERNATIONAL HOLIDAY RESORT, SEA VIEW STORE (DROP PASSENGERS) GUMZANA OFF RAMP (DROP PASSENGERS), QOTYANA (DROP PASSENGERS) A AND TURN LEFT/RIGHT INTO BIZANA TAXI RANK AND DROP PASSENGERS.

RETURN

FROM BIZANA TAXI RANK PICK UP PASSENGERS TO DURBANS MARKET ROAD VIA BROOK STREET. TURN INTO 181 TOWARDS PORT EDWARD. PICK UP PASSENGERS TRAVELING TO DURBAN AT THE FOLLOWING POINTS: QOTYNA, NTLAKWE, REDOUBT, LUKHOLO, GUMZANA OFF RAMP, SEA VIEW STORE, WILD COAST AND CROSS UMTAMVUMAS, MICHEL BRIDGE, TRAVEL PASS THE FOLLOWING PLACES PORT EDWARD, MARGATE, MARGATE AIRPORT AND PORT SHEPSTONE TURN INTO Nº FREEWAY. TRAVEL PASS HIBBERDENE, SEZELA, SCOTTBURGH, UMKOMAAS, AMANZIMTOTI, DURBAN AIRPORT. DRIVE ALONG THE FOLLOWING DROP UP POINTS. TURN INTO JOYNER ROAD (ISIPINGO WEST) AT THE JUNCTION TURN LEFT INTO JEFFELS AND TURN RIGHT INTO WILCOX. AT THE NEXT ROBOT DRIVE PAST INTERSECTION WITH BALTEX AND PROCEED PAST ROBOT INTERSECTION WITH STROUD INTO R102 ISIPINGO RAIL. TURN LEFT INTO OLD MAIN ROAD TO REUNION. DRIVE TO ROBOT M30 UMLAZI AND TURN LEFT ROR ABOUT 100 METRES AND DROP PASSENGERS. TURN BACK INTO M30 AND PROCEED TO ROBOT NEXT TO GLEBLANDS HOSTELS (R102) DRIVE INTO M4 SOUTH COAST FREEWAY AND PROCEED TO MARKET ROAD.

12.12 2206LS22067A10054830 - 12. MARKET ROAD RANK 59 TO PORT SHEPSTONE.

FROM DURBAN'S MARKET ROAD TURN INTO M4 SOUTH COAST, PROCEED TO THE N2 SOUTH COAST BOUND FREEWAY. TRAVEL PAST DURBAN AIRPORT, AMANZIMTOTI, UMKOMAAS, SCOTTBURGH, SEZELA, HIBBERDENE. TURN INTO RIO2 A AND PROCEED PASS UMZUMBE, PUMULA, MELVILLE, BANANA BEACH, SUNWICH PORT, ANERLEY, SOUTH PORT, SEA PARK, UMTENTWENI, PORT SHEPSTONE (TAXI CITY/RYDER STREET RANK).

FROM PORT SHEPSTONE TAXI RANK PROCEED ALONG SAME ROAD TO DURBANS INTERNATIONAL AIRPORT TURN LEFT AT ISIPINGO. TURN INTO JOYNER ROAD (ISIPINGO WEST) AT THE JUNCTION TURN LEFT INTO JEFFELS AND TURN RIGHT INTO WILCOX. AT THE NEXT ROBOT DRIVE PAST INTERSECTION WITH BALTEX AND PROCEED PAST ROBOT INTERSECTION WITH STROUD INTO RIO2 ISIPINGO RAIL. TURN LEFT INTO OLD MAIN ROAD TO REUNION. DRIVE TO ROBOT M30 UNLAZI AND TURN LEFT FOR ABOUT 100 METRES. TURN BACK INTO M30 AND PROCEED TO ROBOT NEXT TO GLEBLANDS HOSTELS (R102) DRIVE INTO SOUTH COAST ROAD, UMBILO R102, ROSSBURGH, CONGELA, KING EDWARD HOSPITAL, DALBRIDGE TURN INTO GALE STREET AND PROCEED TO WEST STREET, TURN INTO WARWICK AVENUE, TURN RIGHT INTO ALICE STREET, TURN LEFT INTO ALBERT, TURN RIGHT INTO UMNGENI, TURN INTO SOLDIERS WAY, TURN INTO LEOPOLD STREET AND INTO MARKET ROAD.

12.13 21004R3100HF10054832 - MARKET ROAD RANK 59 TO PORT ST JOHNS.

FROM DURBANS MARKET ROAD TURN INTO M4 SOUTH COAST, PROCEED TO THE N2 SOUTH COAST BOUND FREEWAY. TRAVEL PAST DURBAN AIRPORT, AMANZIMTOTI, UMKOMAAS, SCOTTBURGH, SEZELA, HIBBERDENE AND PORT SHEPSTONE TURN INTO 161. TRAVEL PASS MARGATE AIRPORT, PORT EDWARD, UMTAMVUNA RIVER, MITCHEL BRIDGE, WILD COAST INTERNATIONAL HOLIDAY RESORT, SEA VIEW STORE (DROP PASSENGERS), GUTYANA (DROP PASSENGERS), A AND TURN LEFT/RIGHT INTO BIZANA TAXI RANK AND DROP PASSENGERS VIA NOMLACU AND LUDEKEHALT, MAGUSHENI (DROP PASSENGERS). NTLENZI HALT (DROP PASSENGERS MARASHU (DROP PASSENGERS), SIGCAU TRAINING SCHOOL (DROP PASSENGERS), ESIPHAQENI (DROP PASSENGERS) PROCEED PASS FLAGSTAFF, LUSIKISIKI AND DROP PASSANGERS AT PORT ST. JOHNS TAXI RANK.

RETURN

PICK UP PASSENGERS AND TURN INTO F61 TOWARDS DURBAN. TRAVEL UP TO ISIPINGO AND TURN INTO JOYNER ROAD (ISIPINGO WEST) AT THE JUNCTION TURN LEFT INTO JEFFELS AND TURN RIGHT INTO WILCOX. AT THE NEXT ROBOT DRIVE PAST INTERSECTION WITH BALTEX AND PROCEED PAST ROBOT INTERSECTION WITH STROUD INTO RI02 ISIPINGO RAIL. TURN LEFT INTO OLD MAIN ROAD TO REUNION. DRIVE TO ROBOT MS0 UMLAZI AND TURN LEFT FOR ABOUT 100 METRES AND DROP PASSENGERS. TURN BACK INTO MS0 AND PROCEED TO ROBOT NEXT TO GLEBLANDS HOSTELS (R102) DRIVE INTO M4 SOUTH COAST FREEWAY AND PROCEED TO MARKET ROAD.

12.14 2206RK31001F10054834 - 14. PINETOWN TO BIZANA

FROM PINETOWN TAXI RANK (OPPOSITE GOLDEN PLATE TAKE AWAY AND MALLS PHARMACY) PICK UP PASSENGERS AND PROCCED ALONG HILL STREET AT THE ROBOT TURN LEFT INTO MOODIE STREET AT THE NEXT ROBOT TURN RIGHT INTO OLD MAIN ROAD AND PROCEED INTO CROMPTON STREET. DRIVE INTO MI3 TOWARDS NS FREEWAY TO DURBAN. TRAVEL PASS BRISTON ROAD AND PROCEED ALONG IS TO DURBANS CITY CENTER TURN INTO M4, PROCEED TO THE N2 SOUTH COAST BOUND FREEWAY. TRAVEL PASSES DURBAN AIRPORT, AMANZIMTOTI, UMKOMAAS, SCOTTBURGH, SEZELA, HIBBERDENE AND PORT SHEPSTONE TURN INTO R61. TRAVEL PASS MARGATE AIRPORT, PORT EDWARD, UMTAMVUNA RIVEF MITCHEL BRIDGE, WILD COAST INTERNATIONAL HOLIDAY RESORT, SEA VIEW STORE (DROP PASSENGERS) GUMZANA OFF RAMP (DROP PASSENGERS), LUKHOLO (DROP PASSENGERS), REDOUBT (DROP PASSENGERS), NTLAKWE (DROP PASSENGERS), QOTYANA (DROP PASSENGERS) AND TURN LEFT/RIGHT INTO BIZANA TAXI RANK AND DROP PASSENGERS).

RETURN.

FROM BIZANA TAXI RANK PICK UP PASSENGERS AND TURN INTO 161. TRAVEL ALONG SAME ROAD TO ISIPINGO AND TURN INTO JOYNER ROAD (ISIPINGO WEST) AT THE JUNCTION TURN LEFT INTO JEFFELS AND TURN RIGHT INTO WILCOX. AT THE NEXT ROBOT DRIVE PAST INTERSECTION WITH BALTEX AND PROCEED PAST ROBOT INTERSECTION WITH STROUD INTO 1802 ISIPINGO RAIL. TURN LEFT INTO OLD MAIN ROAD TO REUNION. DRIVE TO ROBOT MSO UMILAZI AND TURN LEFT FOR ABOUT 100 METRES AND DROP PASSENGERS. TURN BACK INTO MSO AND PROCEED TO ROBOT NEXT TO GLEBLANDS HOSTELS (R102) DRIVE INTO M4 SOUTH COAST FREEWAY AND PROCEED TO MARKET ROAD.

12.15 2206RK31005O10054836 - PINETOWN TO FLAGSTAFF.

FROM PINETOWN TAXI RANK (OPPOSITE GOLDEN PLATE TAKE AWAY AND MALLS PHARMACY) PICK UP PASSENGERS AND PROCCED ALONG HILL STREET AT THE ROBOT TURN LEFT INTO MODIE STREET AT THE NEXT ROBOT TURN RIGHT INTO OLD MAIN ROAD AND PROCCED INTO CROMPTON STREET. DRIVE INTO M13 TOWARDS N3 FREEWAY TO DURBAN. TRAVEL PASS BRISTON ROAD AND PROCEED ALONG N3 TO DURBANS CITY CENTER TURN INTO M4, PROCEED TO THE N2 SOUTH COAST BOUND FREEWAY. TRAVEL PASSES DURBAN AIRPORT, AMANZIMTOTI, UMKOMAAS, SCOTTBURGH, SEZELA, HIBBERDENE AND PORT SHEPSTONE TURN INTO 761. TAXVEL PASSES DURBAN AIRPORT, PORT EDWARD, UMTAMVUNA RIVEF MITCHEL BRIDGE, WILD COAST INTERNATIONAL HOLIDAY RESORT, SEA VIEW STORE (DROP PASSENGERS) GUMZANA OFF RAMP (DROP PASSENGERS), LUKHOLO, (DROP PASSENGERS), REDOUBT (DROP PASSENGERS), AND TURN LEFT/RIGHT INTO BIZANA TAXI RANK AND DROP PASSENGERS. VIA NOMLACU AND LUDEKEHALT, MAGUSHENI (DROP PASSENGERS) AND TURN LEFT/RIGHT INTO BIZANA TAXI RANK AND DROP PASSENGERS. VIA NOMLACU AND LUDEKEHALT, MAGUSHENI (DROP PASSENGERS), NITLEZI HALT (DROP PASSENGERS), MARASHU (DROP PASSENGERS), SIGCAU TRAINING SCHOOL (DROP PASSENGERS), SEIPHAQENI (DROP PASSENGERS), ENDANG THE MAGUSHENI (DROP PASSENGERS), AND TURN TO ALONG SAME ROAD TO ISIPINGO. TURN INTO JOYNER ROAD (ISIPINGO WEST) AT THE JUNCTION TURN LEFT INTO JEFFELS AND TURN RIGHT INTO WILCOX. AT THE NEXT ROBOT DRIVE PAST INTERSECTION WITH BALTEX AND PROCEED PAST ROBOT INTERSECTION WITH STROUD INTO RIAD DROP PASSENGERS. TURN LEFT INTO OLD MAIN ROAD TO REUNION. DRIVE TO ROBOT MSO UMLAZI AND TURN LEFT FOR ABOUT 100 METRES AND DROP PASSENGERS. TURN BACK INTO MS OND PROCEED TO ROBOT NEXT TO GLEBLANDS HOSTELS (RIO2) DRIVE INTO M4 SOUTH COAST TURN LEFT TO OLD MAIN ROAD TURN INTO M3 OUTH COAST TURN LEFT TO OLD MAIN ROAD TORN INTO M3 OUTH COAST TURN LEFT TO OLD MAIN ROAD TORN INTO M3 OUTH COAST TURN LEFT TO OLD MAIN ROAD TORN INTO M3 OUTH COAST TURN RIGHT INTO M4 SOUTH COAST TURN LEFT TO OLD MAIN ROAD AND PROCEED TO ROBOT NEXT TO GLEBLANDS HOSTELS (RIO2) DRIVE INTO M4 SOUTH COAST TURN LEFT TOOLD MA

LGKZNG13-2022-JUN

REGION: ALL

12.16 | 2206RK21007710054844 - 16. PINETOWN TO HARDING.

FROM PINETOWN TAXI RANK (OPPOSITE GOLDEN PLATE TAKE AWAY AND MALLS PHARMACY) PICK UP PASSENGERS AND PROCCED ALONG HILL STREET AT THE ROBOT TURN LEFT INTO MOODIE STREET AT THE NEXT ROBOT TURN RIGHT INTO OLD MAIN ROAD AND PROCEED INTO CROMPTON STREET. DRIVE INTO MI3 TOWARDS N3 FREEWAY TO DURBAN. TRAVEL PASS BRISTON ROAD AND PROCEED ALONG N3 TO DURBANS CITY CENTER TURN INTO M4, PROCEED TO THE N2 SOUTH COAST BOUND FREEWAY. TRAVEL PASS DURBAN AIRPORT, AMANZIMTOTI, UMKOMAAS, SCOTTBURGH, SEZELA, HIBBERDENE AND PORT SHEPSTONE, IZINGOLWENI AND AT HARDING DROP PASSENGERS.

RETURN

FROM HARDING TAXI RANK TURN INTO N2 DURBAN AND PROCEED UP TO ISIPINGO AND TURN INTO JOYNER ROAD (ISIPINGO WEST) AT THE JUNCTION TURN LEFT INTO JEFFELS AND TURN RIGHT INTO WILCOX. AT THE NEXT ROBOT DRIVE PAST INTERSECTION WITH BALTEX AND PROCEED PAST ROBOT INTERSECTION WITH STROUD INTO RIO2 ISIPINGO RAIL. TURN LEFT INTO OLD MAIN ROAD TO REUNION. DRIVE TO ROBOT MS UMLAZI AND TURN LEFT FOR ABOUT 100 METRES AND DROP PASSENGERS. TURN BACK INTO MS0 AND PROCEED TO ROBOT NEXT TO GLEBLANDS HOSTELS (R102) DRIVE INTO M4 SOUTH COAST FREEWAY AND PROCEED TO ISIPINGO M3 SOUTH COAST TURN INTO N3, TURN LEFT INTO M7 QUEENSBURG INTO ST. JOHNS AVENUE NEXT ROBOT TURN LEFT TO OLD MAIN ROAD AND TURN INTO MOODIE STREET AND TURN RIGHT INTO HILL STREET AND DROP PASSENGERS AT PINETOWN TAXI RANK.

12.17 21004R21008S10054847 - 17. PINETOWN TO IZINGOLWENI.

FROM PINETOWN TAXI RANK (OPPOSITE GOLDEN PLATE TAKE AWAY AND MALLS PHARMACY) PICK UP PASSENGERS AND PROCCED ALONG HILL STREET AT THE ROBOT TURN LEFT INTO MOODIE STREET AT THE NEXT ROBOT TURN RIGHT INTO OLD MAIN ROAD AND PROCEED INTO CROMPTON STREET. DRIVE INTO M'3 TOWARDS NO FREEWAY TO DURBAN. TRAVEL PASS BRISTON ROAD AND PROCEED ALONG 18 TO DURBANS CITY CENTER TURN INTO MA, PROCEED TO THE NZ SOUTH COAST BOUND FREEWAY. TRAVEL PASS DURBAN AIRPORT, AMANZIMTOTI, UMKOMAAS, SCOTTBURGH, SEZELA, HIBBERDENE AND PORT SHEPSTONE DROP PASSENGERS. TRAVEL TOWARDS PADDOCK TO IZINGOLWENI TAXI RANK.

RETURN

FROM IZINGOLWENI TAXI RANK PICK UP PASSENGERS AND TURN BACK ALONG NETO DURBAN. DRIVE TO ISIPINGO AND TURN INTO JOYNER ROAD (ISIPINGO WEST) AT THE JUNCTION TURN LEFT INTO JEFFELS AND TURN RIGHT INTO WILCOX. AT THE NEXT ROBOT DRIVE PAST INTERSECTION WITH BALTEX AND PROCEED PAST ROBOT INTERSECTION WITH STROUD INTO RIO2 ISIPINGO RAIL. TURN LEFT INTO OLD MAIN ROAD TO REUNION. DRIVE TO ROBOT M30 UMLAZI AND TURN LEFT FOR ABOUT 100 METRES AND DROP PASSENGERS. TURN BACK INTO M30 AND PROCEED TO ROBOT NEXT TO GLEBLANDS HOSTELS (R102) DRIVE INTO M4 SOUTH COAST FREEWAY AND PROCEED TO ISIPINGO M4 SOUTH COAST TURN INTO N3, TURN LEFT INTO M7 QUEENSBURG INTO ST. JOHNS AVENUE NEXT ROBOT TURN LEFT TO OLD MAIN ROAD AND TURN INTO MOODIE STREET AND TURN RIGHT INTO HILL STREET AND DROP PASSENGERS AT PINETOWN TAXI RANK.

12.18 2206RK21009Z10054848 - PINETOWN TO KOKSTAD

FROM PINETOWN TAXI RANK (OPPOSITE GOLDEN PLATE TAKE AWAY AND MALLS PHARMACY) PICK UP PASSENGERS AND PROCCED ALONG HILL STREET AT THE ROBOT TURN LEFT INTO MOODIE STREET AT THE NEXT ROBOT TURN RIGHT INTO OLD MAIN ROAD AND PROCEED INTO CROMPTON STREET. DRIVE INTO MI3 TOWARDS NS FREEWAY TO DURBAN. TRAVEL PASS BRISTON ROAD AND PROCEED ALONG 18 TO DURBAN'S CITY CENTER TURN INTO M4, PROCEED TO THE NZ SOUTH COAST BOUND FREEWAY. TRAVEL PASS OLD DURBAN AIRPORT, AMANZIMTOTI, UNKOMAAS, SCOTTBURGH, SEZELA, HIBBERDENE AND PORT SHEPSTONE DROP PASSENGERS. DRIVE PASS IZINGOLWENI, HARDING AND TURN INTO R66 TO KOKSTAD AND DROP PASSENGERS. FROM KOKSTAD TAXI RANK PICK UP PASSENGERS AND TRAVEL ALONG THE SAME ROUTE TO ISIPINGO AND TURN INTO JOYNER ROAD (ISIPINGO WEST) AT THE JUNCTION TURN LEFT INTO JEFFELS AND TURN RIGHT INTO WILCOX. AT THE NEXT ROBOT DRIVE PAST INTERSECTION WITH BALTEX AND PROCEED PAST ROBOT INTERSECTION WITH STROUD INTO R02 ISIPINGO RAIL. TURN LEFT INTO OLD MAIN ROAD TO REUNION. DRIVE TO ROBOT MS UNLAZI AND TURN LEFT INTO MY DIRFTERS AND TURN DRIVE TO ROBOT MS AND KINCO PASSENGERS. TURN BACK INTO MS AND PROCEED TO ROBOT NEXT TO GLEBILANDS HOSTELIS (R102) DRIVE INTO MA SOUTH COAST FREEWAY AND PROCEED TO ISIPINGO MS SOUTH COAST TURN INTO N3, TURN LEFT INTO M7 QUEENSBURG INTO ST. JOHNS AVENUE NEXT ROBOT TURN LEFT TO OLD MAIN ROAD AND TURN INTO MIGHT INTO M7 QUEENSBURG INTO ST. JOHNS AVENUE NEXT ROBOT TURN LEFT TO OLD MAIN ROAD AND TURN INTO MILCONST TURN LEFT INTO M7 QUEENSBURG INTO ST. JOHNS AVENUE NEXT ROBOT TURN LEFT TO OLD MAIN ROAD AND TURN INTO MICO HILL STREET AND DROP PASSEGERS AT PINETOWN TAX! RANK.

12.19 2206RK3203IY10054850 - 19. PINETOWN TO LUSIKISIKI.

FROM PINETOWN TAXI RANK (OPPOSITE GOLDEN PLATE TAKE AWAY AND MALLS PHARMACY) PICK UP PASSENGERS AND PROCCED ALONG HILL STREET AT THE ROBOT TURN LEFT INTO MOODIE STREET AT THE NEXT ROBOT TURN RIGHT INTO OLD MAIN ROAD AND PROCEED INTO CROMPTON STREET. DRIVE INTO MI3 TOWARDS N3 FREEWAY TO DURBAN. TRAVEL PASS BRISTON ROAD AND PROCEED ALONG IS TO DURBANS CITY CENTER TURN INTO M4, PROCEED TO THE N2 SOUTH COAST BOUND FREEWAY. TRAVEL PASS DURBAN AIRPORT, AMANZIMTOTI, UMKOMAAS, SCOTTBURGH, SEZELA, HIBBERDENE AND PORT SHEPSTONE TURN INTO M3.1 TRAVEL PASS MARGATE AIRPORT, MARGATE, PORT EDWARD, BIZANA, LUDEKE HALT, MAGUSTAFF AND PROCEED TO LUSIKISHIKI (DROP PASSENGERS).

RETURN

FROM LUSIKISIKI TAXI RANK TURN INTO R61 AND PROCEED TOWARDS DURBAN TO ISIPINGO (M4 SOUTH COAST) AND TURN INTO JOYNER ROAD (ISIPINGO WEST), AT THE JUNCTION TURN LEFT INTO JEFFELS AND TURN RIGHT INTO WILCOX. AT THE NEXT ROBOT DRIVE PAST INTERSECTION WITH BALTEX AND PROCEED PAST ROBOT INTERSECTION WITH STROUD INTO ROZ ISIPINGO RAIL. TURN LEFT INTO OLD MAIN ROAD TO REUNION. DRIVE TO ROBOT M30 UMLAZI AND TURN LEFT FOR ABOUT 100 METRES AND DROP PASSENGERS. TURN BACK INTO M30 AND PROCEED TO ROBOT NEXT TO GLEBLANDS HOSTELS (R102) DRIVE INTO M4 SOUTH COAST FREEWAY AND PROCEED TO ISIPINGO M4 SOUTH COAST TURN INTO N3, TURN LEFT INTO M7 QUEENSBURG INTO ST. JOHNS AVENUE NEXT ROBOT TURN LEFT TO OLD MAIN ROAD AND TURN INTO MOODIE STREET AND TURN RIGHT INTO HILL STREET AND DROP PASSENGERS AT PINETOWN TAXI RANK.

12.20 2206RK22019O10054851 - PINETOWN TO MATATIELE.

FROM PINETOWN TAXI RANK (OPPOSITE GOLDEN PLATE TAKE AWAY AND MALLS PHARMACY) PICK UP PASSENGERS AND PROCCED ALONG HILL STREET AT THE ROBOT TURN RIGHT INTO OLD MAIN ROAD AND PROCEED INTO CROMPTON STREET. DRIVE INTO MIS TOWARDS NS FREEWAY TO DURBAN. TRAVEL PASS BRISTON ROAD AND PROCEED ALONG NS TO DURBANS CITY CENTER TURN INTO M4, PROCEED TO THE N2 SOUTH COAST BOUND FREEWAY. TRAVEL PASS DURBAN AIRPORT, AMANZIMTOTI, UMKOMAAS, SCOTTBURGH, SEZELA, HIBBERDENE AND PORT SHEPSTONE AND PROCEED PAST IZINGOLWENI, HARDING, KOKSTAD (766) TURN INTO KOKSTAD TAXI RANK.

RETURN

PICK UP PASSENGERS AND DRIVE INTO RI66 ROAD AFTER KOKSTAD TURN INTO NO TO DURBAN INTERNATIONAL AIRPORT. AT ISIPINGO DRIVE LEFT TURN INTO JOYNER ROAD (ISIPINGO WEST) AT THE JUNCTION TURN LEFT INTO JEFFELS AND TURN RIGHT INTO WILCOX. AT THE NEXT ROBOT DRIVE PAST INTERSECTION WITH STROUG ISIPINGO RAIL. TURN LEFT INTO OLD MAIN ROAD TO REUNION. DRIVE TO ROBOT M30 UMILAZI AND TURN LEFT FOR ABOUT 100 METRES AND DROP PASSENGERS. TURN BACK INTO M30 AND PROCEED TO GLEDANDS HOSTELS (R102) DRIVE INTO M4 SOUTH COAST FREEWAY AND PROCEED TO ISIPINGO M4 SOUTH CO LEFT TO OLD MAIN ROAD AND TURN INTO MOODIE STREET AND TURN RIGHT INTO HILL STREET AND DROP PASSENGERS AT PINETOWN TAXI RANK.



LGKZNG13-2022-JUN

REGION: ALL

12.21 2206RK22022210054852 - PINETOWN TO MT AYLIFF.

FROM PINETOWN TAXI RANK (OPPOSITE GOLDEN PLATE TAKE AWAY AND MALLS PHARMACY) PICK UP PASSENGERS AND PROCCED ALONG HILL STREET AT THE ROBOT TURN LEFT INTO MOODIE STREET AT THE NEXT ROBOT TURN RIGHT INTO OLD MAIN ROAD AND PROCEED INTO CROMPTON STREET. DRIVE INTO MAY TOWARDS NS FREEWAY TO DUBBAN. TRAVEL PASS BIRTON ROAD AND PROCEED ALONG MY TO DUBBANS CITY CENTER TURN INTO M4, PROCEED TO THE N2 SOUTH COAST BOUND FREEWAY. TRAVEL PASS DURBAN AIRPORT, AMANZIMTOTI, UMKOMAAS, SCOTTBURGH, SEZELA, HIBBERDENE AND PORT SHEPSTONE. TRAVEL PAST IZINGOLWENI, HARDING, KOKSTAD, PHAKADE AND INTO MT AYLIFF TAXI RANK (DROP PASSENGERS).

RETURN

FROM MT AYLIFF TAXI RANK PICK UP PASSENGERS AND RETURN ALONG SAME ROUTE TO ISIPINGO. TURN LEFT INTO JOYNER ROAD (ISIPINGO WEST) AT THE JUNCTION TURN LEFT INTO JEFFELS AND TURN RIGHT INTO WILCOX. AT THE NEXT ROBOT DRIVE PAST INTERSECTION WITH BALTEX AND PROCEED PAST ROBOT INTERSECTION WITH STROUD INTO RIQ2 ISIPINGO RAIL. TURN LEFT INTO OLD MAIN ROAD TO REUNION. DRIVE TO ROBOT M30 UMILAZI AND TURN LEFT FOR ABOUT 100 METRES AND DROP PASSENGERS. TURN BACK INTO M30 AND PROCEED TO ROBOT NEXT TO GLEBLANDS HOSTELS (R102) DRIVE INTO M4 SOUTH COAST FREEWAY AND PROCEED TO ISIPINGO M4 SOUTH CO LEFT TO OLD MAIN ROAD AND TURN INTO MOODIE STREET AND TURN RIGHT INTO HILL STREET AND TURN RIGHT RIGHT

12.22 2206RK2100EI10054856 - 22. PINETOWN TO MT FRERE.

FROM PINETOWN TAXI RANK (OPPOSITE GOLDEN PLATE TAKE AWAY AND MALLS PHARMACY) PICK UP PASSENGERS AND PROCCED ALONG HILL STREET AT THE ROBOT TURN LEFT INTO MOODIE STREET AT THE NEXT ROBOT TURN RIGHT INTO OLD MAIN ROAD AND PROCEED INTO CROMPTON STREET. DRIVE INTO M13 TOWARDS NS FREEWAY TO DURBAN. TRAVEL PASS BRISTON ROAD AND PROCEED ALONG NS TO DURBANS CITY CENTER TURN INTO M4, PROCEED TO THE N2 SOUTH COAST BOUND FREEWAY. TRAVEL PASS DURBAN AIRPORT, AMANZIMTOTI, UMKOMAAS, SCOTTBURGH, SEZELA, HIBBERDENE AND PORT SHEPSTONE. TRAVEL PAST IZINGOLWENI, HARDING, KOKSTAD, PHAKADE AND INTO MT AYLIFF, AND AT MOUNT FRERE TAXI RANK DROP PASSENGERS.

RETURN

FROM MOUNT FRERE TAXI RANK PICK UP PASSENGERS TURN BACK TO N AND PROCEED TO DURBAN INTERNATIONAL AIRPORT. AT ISIPINGO TURN LEFT INTO JOYNER ROAD (ISIPINGO WEST) AT THE JUNCTION TURN LEFT INTO JEFFELS AND TURN RIGHT INTO WILCOX. AT THE NEXT ROBOT DRIVE PAST INTERSECTION WITH BALTEX AND PROCEED PAST ROBOT INTERSECTION WITH STROUD INTO R02 ISIPINGO RAIL. TURN LEFT INTO OLD MAIN ROAD TO REUNION. DRIVE TO ROBOT MSO UMLAZI AND TURN LEFT FOR ABOUT 100 METRES AND DROP PASSENGERS. TURN BACK INTO MSO AND PROCEED TO ROBOT NEXT TO GLEBLANDS HOSTELS (R102) DRIVE INTO M4 SOUTH COAST FREEWAY AND PROCEED TO ISIPINGO MS SOUTH CO

12.23 2206RK3202US10054857 - PINETOWN TO UMTATA

FROM PINETOWN TAXI RANK (OPPOSITE GOLDEN PLATE TAKE AWAY AND MALLS PHARMACY) PICK UP PASSENGERS AND PROCCED ALONG HILL STREET AT THE ROBOT TUDN RIGHT INTO DED MAIN ROAD AND PROCCED INTO CROMPTON STREET. AND RIVE INTO MIS TOWARDS NS FREEWAY TO DURBAN. TRAVEL PASS BRISTON ROAD AND PROCCED ALONG MY TO DURBANS CITY CENTER TURN INTO M4, PROCEED TO THE N2 SOUTH COAST BOUND FREEWAY. TRAVEL PASS DURBAN AIRPORT, AMANZIMITOTI, UMKOMAAS, SCOTTBURGH, SEZELA, HIBBERDENE AND PORT SHEPSTONE. TRAVEL PASS IZINGOLWENI, HARDING, KOKSTAD, PHAKADE AND INTO MT AYLIFF, MOUNT FRERE, QUMBU, TSOLO AND TURN INTO UMTATA TAXI RANK DROP PASSENGERS.

RETURN

FROM UMTATA TAXI RANK PICK UP PASSENGERS AND TURN BACK INTO **10** TRAVEL ALONG SAME ROUTE TO DURBAN INTERNATIONAL AIRPORT. AT ISIPINGO TURN LEFT INTO JOYNER ROAD (ISIPINGO WEST) AT THE JUNCTION TURN LEFT INTO JEFFELS AND TURN RIGHT INTO WILCOX. AT THE NEXT ROBOT DRIVE PAST INTERSECTION WITH BALTEX AND PROCEED PAST ROBOT INTERSECTION WITH STROUD INTO RO2 ISIPINGO RAIL. TURN LEFT INTO OLD MAIN ROAD TO REUNION. DRIVE TO ROBOT M30 UMLAZI AND TURN LEFT FOR ABOUT 100 METRES AND DROP PASSENGERS. TURN BACK INTO M30 AND PROCEED TO ROBOT NEXT TO GLEBLANDS HOSTELS (R102) DRIVE INTO M4 SOUTH COAST FREEWAY AND PROCEED TO ISIPINGO M4 SOUTH CO LEFT TO OLD MAIN ROAD AND TURN INTO MOODIE STREET AND TURN RIGHT INTO HILL STREET AND DROP PASSENGERS AT PINETOWN TAXI RANK

12.24 | 2206RK31001F10054858 - PINETOWN TO MZAMBA.

FROM PINETOWN TAXI RANK (OPPOSITE GOLDEN PLATE TAKE AWAY AND MALLS PHARMACY) PICK UP PASSENGERS AND PROCCED ALONG HILL STREET AT THE ROBOT TURN LEFT INTO MOODIE STREET AT THE NEXT ROBOT TURN RIGHT INTO OLD MAIN ROAD AND PROCEED INTO CROMPTON STREET. DRIVE INTO MI3 TOWARDS NS FREEWAY TO DURBAN. TRAVEL PASS BRISTON ROAD AND PROCEED ALONG BY TO DURBANS CITY CENTER TURN INTO M4, PROCEED TO THE N2 SOUTH COAST BOUND FREEWAY. TRAVEL PASS DURBAN AIRPORT, AMANZIMTOTI, UMKOMAAS, SCOTTBURGH, SEZELA, HIBBERDENE AND PORT SHEPSTONE TURN INTO M3. TRAVEL PASS MARGATE AIRPORT, MARGATE, PORT EDWARD, UMTAMVUMA RIVER, MITCHEL BRIDGE, WILD COAST SUN INTERNATIONAL HOLIDAY RESORT, SEA VIEW STORE (DROP PASSENGERS) GUMZANA OFF RAMP (DROP PASSENGERS), LUKHOLO (DROP PASSENGERS), REDOUBT (DROP PASSENGERS), NTLAKWE (DROP PASSENGERS), QOTYANA (DROP PASSENGERS) AND TURN LEFT/RIGHT INTO BIZANA TAXI RANK AND DROP PASSENGERS).

RETURN.

FROM MZAMBA TAXI RANK PICK UP PASSENGERS AND TURN BACK INTO 161 TO DURBAN. AT ISIPINGO TURN LEFT INTO JOYNER ROAD (ISIPINGO WEST) AT THE JUNCTION TURN LEFT INTO JEFFELS AND TURN RIGHT INTO WILCOX. AT THE NEXT ROBOT DRIVE PAST INTERSECTION WITH BALTEX AND PROCEED PAST ROBOT INTERSECTION WITH STROUD INTO RIO2 ISIPINGO RAIL. TURN LEFT INTO OLD MAIN ROAD TO REUNION. DRIVE TO ROBOT M30 UMLAZI AND TURN LEFT FOR ABOUT 100 METRES AND DROP PASSENGERS. TURN BACK INTO M30 AND PROCEED TO ROBOT NEXT TO GLEBLANDS HOSTELS (R102) DRIVE INTO M4 SOUTH COAST FREEWAY AND PROCEED TO ISIPINGO M4 SOUTH CO LEFT TO OLD MAIN ROAD AND TURN INTO MOODIE STREET AND TURN RIGHT INTO HILL STREET AND DROP PASSENGERS AT PINETOWN TAXI RANK.

12.25 | 2206RK22067A10054860 - 25. PINETOWN TO PORT SHEPSTONE

FROM PINETOWN TAXI RANK (OPPOSITE GOLDEN PLATE TAKE AWAY AND MALLS PHARMACY) PICK UP PASSENGERS AND PROCCED ALONG HILL STREET AT THE ROBOT TURN RIGHT INTO OLD MAIN ROAD AND PROCEED INTO CROMPTON STREET. DRIVE INTO MIS TOWARDS NS FREEWAY TO DUBBAN. TRAVEL PASS BRISTON ROAD AND PROCEED ALONG IS TO DUBBANAYS CITY CENTER TURN INTO M4, PROCEED TO THE N2 SOUTH COAST BOUND FREEWAY. TRAVEL PASS DUBBAN AIRPORT, AMANZIMTOTI, UMKOMAAS, SCOTTBURGH, SEZELA, HIBBERDENE TURN INTO R102 A AND PROCEED PASS UMZUMBE, PUMULA, MELVILLE, BANANA BEACH, SUNWICH PORT, ANERLEY, SOUTH PORT, SEA PARK, UMTENTWEN, PORT SHEPSTONE (TAXI CITY/RYDER STREET RANK).

RETURN

FROM PORT SHEPSTONE TAXI RANK PROCEED ALONG THE SAME ROAD TO DURBANS INTERNATIONAL AIRPORT TURN LEFT INTO ISIPINGO. TURN LEFT INTO JOYNER ROAD (ISIPINGO WEST) AT THE JUNCTION TURN LEFT INTO JEFFELS AND TURN RIGHT INTO WILCOX. AT THE NEXT ROBOT DRIVE PAST INTERSECTION WITH BALTEX AND PROCEED PAST ROBOT INTERSECTION WITH STROUD INTO ROZ ISIPINGO RAIL TURN LEFT INTO ALD MAIN ROAD TO REUNION. DRIVE TO ROBOT MSO UMLAZI AND TURN LEFT FOR ABOUT 100 METRES. TURN BACK INTO M30 AND PROCEED TO ROBOT NEXT TO GLEBLANDS HOSTELS (R102) DRIVE INTO M3 COUTH COAST FREEWAY AND PROCEED TO ISIPINGO MS SOUTH CO LEFT TO OLD MAIN ROAD AND TURN INTO MOODIE STREET AND TURN RIGHT INTO HILL STREET AND DROP PASSENGERS AT PINETOWN TAXI RANK.



LGKZNG13-2022-JUN

REGION: ALL

12.26 | 2206RK22067A10054862 - 25. PINETOWN TO PORT SHEPSTONE.

FROM PINETOWN TAXI RANK (OPPOSITE GOLDEN PLATE TAKE AWAY AND MALLS PHARMACY) PICK UP PASSENGERS AND PROCCED ALONG HILL STREET AT THE ROBOT TURN LEFT INTO MOODIE STREET AT THE NEXT ROBOT TURN RIGHT INTO OLD MAIN ROAD AND PROCEED INTO CROMPTON STREET. DRIVE INTO MI3 TOWARDS NS FREEWAY TO DURBAN. TRAVEL PASS BRISTON ROAD AND PROCEED ALONG 18 TO DURBANS CITY CENTER TURN INTO MA, PROCEED TO THE N2 SOUTH COAST BOUND FREEWAY. TRAVEL PASS DURBAN AIRPORT, AMANZIMTOTI, UMKOMAAS, SCOTTBURGH, SEZELA, HIBBERDENE TURN INTO R102 A AND PROCEED PASS UMZUMBE, PUMULA, MELVILLE, BANANA BEACH, SUNWICH PORT, ANERLEY, SOUTH PORT, SEA PARK, UMTENTWENI, PORT SHEPSTONE (TAXI CITY/RYDER STREET RANK).

RETURN

FROM PORT SHEPSTONE TAXI RANK PROCEED ALONG THE SAME ROAD TO DURBANS INTERNATIONAL AIRPORT TURN LEFT INTO ISIPINGO. TURN LEFT INTO JOYNER ROAD (ISIPINGO WEST) AT THE JUNCTION TURN LEFT INTO JEFFELS AND TURN RIGHT INTO WILCOX. AT THE NEXT ROBOT DRIVE PAST INTERSECTION WITH BALTEX AND PROCEED PAST ROBOT INTERSECTION WITH STROUD INTO RO2 ISIPINGO RAIL. TURN LEFT INTO OLD MAIN ROAD TO REUNION. DRIVE TO ROBOT MSO UMLAZI AND TURN LEFT FOR ABOUT 100 METRES. TURN BACK INTO MSO AND PROCEED TO ROBOT NEXT TO GLEBLANDS HOSTELS (R102) DRIVE INTO MS SOUTH COAST FREEWAY AND PROCEED TO ISIPINGO MS SOUTH CO LEFT TO OLD MAIN ROAD AND TURN INTO MOODIE STREET AND TURN RIGHT INTO HILL STREET AND DROP PASSENGERS AT PINETOWN TAXI RANK.

12.27 2206RK3203GK10054864 - 26. PINETOWN TO PORT ST JOHNS.

FROM PINETOWN TAXI RANK (OPPOSITE GOLDEN PLATE TAKE AWAY AND MALLS PHARMACY) PICK UP PASSENGERS AND PROCEED ALONG HILL STREET AT THE ROBOT TURN LEFT INTO MOODIE STREET. AT THE NEXT ROBOT TURN RIGHT INTO OLD MAIN ROAD AND PROCEED INTO CROMPTON STREET. DRIVE TURN INTO MP PROCEED TO THE N2 SOUTH COAST BOUND FREEWAY. TRAVEL PAST DURBAN INTERNATIONAL AIRPORT, AMANZIMTOTI, UMKOMAAS, SCOTTBURGH, SEZELA, HIBBERDENE AND PORT SHEPSTONE TURN INTO FB1. TRAVEL PAST MARGATE AIRPORT, MARGATE, PORT EDWARD, BIZANA, FLAGSTAFF, LUSIKISIKI AND PORT ST. JOHNS TAXI RANK DROP PASSENGERS.

RETURN

FROM PORT ST. JOHNS TAXI RANK PICK UP PASSENGERS AND TURN INTO M QUEENSBURG TURN INTO ST. JOHNS AVENUE NEXT ROBOT TURN LEFT TO OLD MAIN ROAD AND TURN INTO MOODIE STREET AND TURN INTO HILL STREET AND DROP PASSENGERS AT PINETOWN TAXI RANK.

12.28 | 2206RK3100KI10054868 - 27, PINETOWN TO TABANKULU.

FROM PINETOWN TAXI RANK (OPPOSITE GOLDEN PLATE TAKE AWAY AND MALLS PHARMACY) PICK UP PASSENGERS AND PROCCED ALONG HILL STREET AT THE ROBOT TURN LEFT INTO MOODIE STREET AT THE NEXT ROBOT TURN RIGHT INTO OLD MAIN ROAD AND PROCEED INTO CROMPTON STREET. DRIVE INTO MIS TOWARDS IS FREEWAY TO DURBAN. TRAVEL PASS BRISTON ROAD AND PROCEED ALONG IS TO DURBANS CITY CENTER TURN INTO M4, PROCEED TO THE N2 SOUTH COAST BOUND FREEWAY. TRAVEL PASS DURBAN AIRPORT, AMANZIMTOTI, UMKOMAAS, SCOTTBURGH, SEZELA, HIBBERDENE AND PORT SHEPSTONE. TRAVEL PAST IZINGOLWENI, HARDING, KOKSTAD, MT AYLIFF AND NEAR SUGAR BUSH TURN LEFT TO TABANKULU TAXI TANK.

RETURN

FROM TABANKULU TAXI RANK PICK UP PASSENGERS TO DURBAN. PROCEED TO ISIPINGO. TURN LEFT INTO JOYNER ROAD (ISIPINGO WEST) AT THE JUNCTION TURN LEFT INTO JEFFELS AND TURN RIGHT INTO WILCOX. AT THE NEXT ROBOT DRIVE PAST INTERSECTION WITH BALTEX AND PROCEED PAST ROBOT INTERSECTION WITH STROUD INTO RIO2 ISIPINGO RAIL. TURN LEFT INTO OLD MAIN ROAD TO REUNION. DRIVE TO ROBOT MS0 UMLAZI AND TURN LEFT FOR ABOUT 100 METRES DROP PASSENGERS. TURN BACK INTO M30 AND PROCEED TO ROBOT NEXT TO GLEBLANDS HOSTELS (R102) DRIVE INTO M4 SOUTH COAST FREEWAY.

12.29 2206LS31001F10054951 - 28, WEMA TO BIZANA

FROM DURBANS MARKET ROAD TURN INTO M4 SOUTH COAST, PROCEED TO THE N2 SOUTH COAST BOUND FREEWAY. TRAVEL PAST DURBAN AIRPORT, AMANZIMTOTI, UMKOMAAS, SCOTTBURGH, SEZELA, HIBBERDENE AND PORT SHEPSTONE TURN INTO N61. TRAVEL PASS MARGATE AIRPORT, PORT EDWARD, UMTAMVUNA RIVER, MITCHEL BRIDGE, WILD COAST INTERNATIONAL HOLIDAY RESORT, SEA VIEW STORE (DROP PASSENGERS) GUMZANA OFF RAMP (DROP PASSENGERS), LUKHOLO (DROP PASSENGERS), REDOUBT (DROP PASSENGERS), NTLAKWE (DROP PASSENGERS), QOYTYNA (DROP PASSENGERS) AND TURN LEFT/RIGHT INTO BIZANA TAXI RANK AND DROP PASSENGERS VIA NOMLACU AND LUDEK! HALT.

RETURN.

FROM BIZANA TAXI RANK PICK UP PASSENGERS TO DURBANS MARKET ROAD VIA BROOK STREET. TURN INTO 181 TOWARDS PORT EDWARD. PICK UP PASSENGERS TRAVELING TO DURBAN AT THE FOLLOWING POINTS: QOTYANA, NTLAKWE, REDOUBT, LUKHOLO, GUMZANA OFF RAMP, SEA VIEW STORE, WILD COAST SUN AND CROSSS UNTAMVUNAS MITCHEL BRIDGE, TRAVEL PAST THE FOLLOWING PLACES PORT EDWARD, MARGATE, MARGATE AIRPORT AND PORT SHEPSTONE TURN INTO 18 FREEWAY. TRAVEL PAST HIBBERDENE, SEZELA, SCOTTBUGH, UMKOMAAS, AMANZIMTOTI, DURBAN AIRPORT. DRIVE ALONG THE FOLLOWING DROP UP POINTS. TURN INTO JOYNER ROAD (ISIPINGO WEST) AT THE JUNCTION TURN LEFT INTO JEFFELS AND TURN RIGHT INTO WILCOX. AT THE NEXT ROBOT DRIVE PAST INTERSECTION WITH BALTEX AND PROCEED PAST ROBOT INTERSECTION WITH STROUD INTO R102 ISIPINGO RAIL. TURN LEFT INTO OLD MAIN ROAD TO REUNION. DRIVE TO ROBOT M30 UMLAZI AND TURN LEFT FOR ABOUT 100 METRES DROP PASSENGERS. TURN BACK INTO M30 AND PROCEED TO ROBOT NEXT TO GLEBLANDS HOSTELS AND PROCEED ALONG PENDLEBURY TO SWINTON ROAD TAXI RANK (WEMA).

12.30 2206LS31005O10054952 - WAMA TO FLAGSTAFF.

FROM DURBANS MARKET ROAD TURN INTO M4 SOUTH COAST, PROCEED TO THE N2 SOUTH COAST BOUND FREEWAY. TRAVEL PAST DURBAN AIRPORT, AMANZIMTOTI, UMKOMAAS, SCOTTBURGH, SEZELA, HIBBERDENE AND PORT SHEPSTONE TURN INTO N61. TRAVEL PASS MARGATE AIRPORT, PORT EDWARD, UMTAMVUNA RIVER, MITCHEL BRIDGE, WILD COAST INTERNATIONAL HOLIDAY RESORT, SEA VIEW STORE (DROP PASSENGERS) GUMZANA OFF RAMP (DROP PASSENGERS), LUKHOLO (DROP PASSENGERS), REDOUBT (DROP PASSENGERS), NTLAKWE (DROP PASSENGERS), AUTLAKWE (DROP PASSENGERS), AUTLAKWE (DROP PASSENGERS), AUTLAKWE (DROP PASSENGERS), NOMLACU AND LUDEKE HALT, MAGUSHENI (DROP PASSENGERS), NTLENZI HALT (DROP PASSENGERS), MARASHU (DROP PASSENGERS), SIGCAU TRAINING SCHOOL (DROP PASSENGERS), ESIPHAQENI (DROP PASSENGERS) PROCEED AND TURN INTO FLAGSTAFF TAXI RANK AND DROP PASSENGERS.

RETURN

FROM FLAGSTAFF RANK PICK UP PASSENGERS AND TURN INTO R61. PROCEED TO DURBAN TRAVELING PAST THE FOLLOWING: ESIPHAGENI (PICK UP PASSENGERS), SIGCAU TRAINING (PICK UP PASSENGERS), MARASHU (PICK UP PASSENGERS), NTLEZI HALT (PICK UP PASSENGERS). TRAVEL PASSES BIZANA, REDOUBT STORE, GUMZANA OFF RAMP, WILD COAST SUN INTERNATIONAL, UMTAMVUNAS MITCHEL BRIDGE, PORT EDWARD, MARGATE, MARGATE AIRPORT AND PORT SHEPSTONG TURN INTO NE FREEWAY. TRAVELING PASS HIBBERDEDNE, SEZELA, SCOTTBURGH, UMKOMAAS, AMANZIMTOTI. TURN INTO JOYNER ROAD (ISIPINGO WEST) AT THE JUNCTION TURN LEFT INTO JEFFELS AND TURN RIGHT INTO WILCOX. AT THE NEXT ROBOT DRIVE PAST INTERSECTION WITH BALTEX AND PROCEED APAST ROBOT INTERSECTION WITH STROUD INTO R02 ISIPINGO PAIL. TURN LEFT INTO OLD MAIN ROAD TO REUNION. DRIVE TO ROBOT M30 UMLAZI AND TURN LEFT FOR ABOUT 100 METRES DROP PASSENGERS. TURN BACK INTO M30 AND PROCEED TO ROBOT NEXT TO GLEBLANDS HOSTELS (R102) AND PROCEED ALONG PENDLEBURY TO SWINTON ROAD TAXI RANK (WEMA).



LGKZNG13-2022-JUN

REGION: ALL

12.31 2206LS21007710054953 - 30. WEMA TO HARDING.

FROM DURBANS MARKET ROAD TURN INTO M4 SOUTH COAST, PROCEED TO THE № SOUTH COAST BOUND FREEWAY. TRAVEL PAST DURBAN AIRPORT, AMANZIMTOTI, UMKOMAAS, SCOTTBURGH, SEZELA, HIBBERDENE AND PORT SHEPSTONE TURN INTO № PASS MARBURG, PADDOCK AND IZINGOLWENI TO HARDING.

RETURN

TURN INTO JOYNER ROAD (ISIPINGO WEST) AT THE JUNCTION TURN LEFT INTO JEFFELS AND TURN RIGHT INTO WILCOX. AT THE NEXT ROBOT DRIVE PAST INTERSECTION WITH BALTEX AND PROCEED PAST ROBOT INTERSECTION WITH STROUD INTO R02 ISIPINGO RAIL. TURN LEFT INTO OLD MAIN ROAD TO REUNION, DRIVE TO ROBOT M30 UNIAZI AND TURN LEFT FOR ABOUT 100 METRES DROP PASSENGERS. TURN BACK INTO M30 AND PROCEED TO ROBOT NEXT TO GLEBLANDS HOSTELS (R102) AND PROCEED ALONG PENDLEBURY TO SWINTON ROAD TAXI RANK (WEMA).

12.32 2206LS21008S10054954 - 31. WEMA TO IZINGOLWENI.

FROM DURBANS MARKET ROAD TURN INTO M4 SOUTH COAST, PROCEED TO THE N2 SOUTH COAST BOUND FREEWAY. TRAVEL PAST DURBAN AIRPORT, AMANZIMTOTI, UMKOMAAS, SCOTTBURGH, SEZELA, HIBBERDENE AND PORT SHEPSTONE TURN INTO N2 PASS MARBURG, PADDOCK AND TURN LEFT TO IZINGOLWENI RANK.

RETURN.

TURN INTO JOYNER ROAD (ISIPINGO WEST) AT THE JUNCTION TURN LEFT INTO JEFFELS AND TURN RIGHT INTO WILCOX. AT THE NEXT ROBOT DRIVE PAST INTERSECTION WITH BALTEX AND PROCEED PAST ROBOT INTERSECTION WITH STROUD INTO RIOZ ISIPINGO RAIL TURN LEFT INTO OLD MAIN ROAD TO REUNION, DRIVE TO ROBOT M30 UNILAZI AND TURN LEFT FOR ABOUT 100 METRES O ROP PASSENGERS. TURN BACK INTO M30 AND PROCEED TO ROBOT NEXT TO GLEBLANDS HOSTELS (R102) AND PROCEED ALONG PENDLEBURY TO SWINTON ROAD TAXI RANK (WEMA).

12.33 2206LS21009Z10054955 - 32. WEMA TO KOKSTAD.

FROM DURBANS MARKET ROAD TURN INTO M4 SOUTH COAST, PROCEED TO THE № SOUTH COAST BOUND FREEWAY. TRAVEL PAST DURBAN AIRPORT, AMANZIMTOTI, UMKOMAAS, SCOTTBURGH, SEZELA, HIBBERDENE AND PORT SHEPSTONE TURN INTO № PASS MARBURG, PADDOCK, IZINGOLWENI, HARDING AND TURN RIGHT INTO KOKSTAD.

RETURN

TURN INTO JOYNER ROAD (ISIPINGO WEST) AT THE JUNCTION TURN LEFT INTO JEFFELS AND TURN RIGHT INTO WILCOX. AT THE NEXT ROBOT DRIVE PAST INTERSECTION WITH BALTEX AND PROCEED PAST ROBOT INTERSECTION WITH STROUD INTO R02 ISIPINGO RAIL. TURN LEFT INTO OLD MAIN ROAD TO REUNION. DRIVE TO ROBOT M30 UMIAZI AND TURN LEFT FOR ABOUT 100 METRES DROP PASSENGERS. TURN BACK INTO M30 AND PROCEED TO ROBOT NEXT TO GLEBLANDS HOSTELS (R102) AND PROCEED ALONG PENDLEBURY TO SWINTON ROAD TAXI RANK (WEMA).

12.34 | 2206LS3203IY10054961 - 33. WEMA TO LISIKISIKI.

FROM DURBAN'S MARKET ROAD TURN INTO M4 SOUTH COAST, PROCEED TO THE N2 SOUTH COAST BOUND FREEWAY. TRAVEL PAST DURBAN AIRPORT, AMANZIMTOTI, UMKOMAAS, SCOTTBURGH, SEZELA, HIBBERDENE AND PORT SHEPSTONE. TURN INTO JOYNER ROAD (ISIPINGO WEST) AT THE JUNCTION TURN LEFT INTO JEFFELS AND TURN RIGHT INTO WILCOX. AT THE NEXT ROBOT DRIVE PAST INTERSECTION WITH BALTEX AND PROCEED PAST ROBOT INTERSECTION WITH STROUD INTO RIO2 ISIPINGO RAIL. TURN LEFT INTO OLD MAIN ROAD TO REUNION, DRIVE TO ROBOT M30 UMLAZI AND TURN LEFT FOR ABOUT 100 METRES DROP PASSENGERS. TURN BACK INTO M30 AND PROCEED TO ROBOT NEXT TO GLEBLANDS HOSTELS (R102) AND PROCEED ALONG PENDLEBURY TO SWINTON ROAD TAXI RANK (WEMA).

12.35 2206LS22019O10054962 - WEMA TO MATATIELE

FROM DURBANS MARKET ROAD TURN INTO M4 SOUTH COAST, PROCEED TO THE N2 SOUTH COAST BOUND FREEWAY. TRAVEL PAST DURBAN AIRPORT, AMANZIMTOTI, UMKOMAAS, SCOTTBURGH, SEZELA, HIBBERDENE AND PORT SHEPSTONE TURN INTO N2 PASS MARBURG, PADDOCK, IZINGOLWENI, HARDING PROCEED ALONG N2 TO MOUNT AYLIFF. PAST SUGAR BUSH, PAST RHODE THEN TO RANK TURN INTO JOYNER ROAD (ISIPINGO WEST) AT THE JUNCTION TURN LEFT INTO JEFFELS AND TURN RIGHT INTO WILCOX. AT THE NEXT ROBOT DRIVE PAST INTERSECTION WITH BALTEX AND PROCEED PAST ROBOT INTERSECTION WITH STROUD INTO NO 2 ISIPINGO RAIL. TURN LEFT INTO OLD MAIN ROAD TO REUNION. DRIVE TO ROBOT M30 UMLAZI AND TURN LEFT FOR ABOUT 100 METRES DROP PASSENGERS. TURN BACK INTO M30 AND PROCEED TO ROBOT NEXT TO GLEBLANDS HOSTELS (R102) AND PROCEED ALONG PENDLEBURY TO SWINTON ROAD TAXI RANK (WEMA).

12.36 2206LS22022210054963 - 35.WEMA TO MOUNT AYLIFF

FROM DURBAN'S MARKET ROAD TURN INTO M4 SOUTH COAST, PROCEED TO THE № SOUTH COAST BOUND FREEWAY. TRAVEL PAST DURBAN AIRPORT, AMANZIMTOTI, UMKOMAAS, SCOTTBURGH, SEZELA, HIBBERDENE AND PORT SHEPSTONE TURN INTO № PASS MARBURG, PADDOCK, IZINGOLWENI, HARDING PROCEED ALONG № TO MOUNT AYLIFF.

RETURN.

TURN INTO JOYNER ROAD (ISIPINGO WEST) AT THE JUNCTION TURN LEFT INTO JEFFELS AND TURN RIGHT INTO WILCOX. AT THE NEXT ROBOT DRIVE PAST INTERSECTION WITH BALTEX AND PROCEED PAST ROBOT INTERSECTION WITH STROUD INTO R02 ISIPINGO RAIL. TURN LEFT INTO OLD MAIN ROAD TO REUNION, DRIVE TO ROBOT M30 UNILAZI AND TURN LEFT FOR ABOUT 100 METRES DROP PASSENGERS. TURN BACK INTO M30 AND PROCEED TO ROBOT NEXT TO GLEBLANDS HOSTELS (R102) AND PROCEED ALONG PENDLEBURY TO SWINTON ROAD TAXI RANK (WEMA).

12.37 | 2206LS22035T10054964 - WEMA TO MT FRERE

FROM DURBAN'S MARKET ROAD TURN INTO M4 SOUTH COAST, PROCEED TO THE № SOUTH COAST BOUND FREEWAY. TRAVEL PAST DURBAN AIRPORT, AMANZIMTOTI, UMKOMAAS, SCOTTBURGH, SEZELA, HIBBERDENE AND PORT SHEPSTONE TURN INTO № PASS MARBURG, PADDOCK, IZINGOLWENI, HARDING PROCEED ALONG № PAST MOUNT AYLIFF, MOUNT FRERE.

RETURN

FROM MOUNT FRERE TURN BACK INTO N2 TO DURBAN. AT ISIPINGO TURN LEFT TURN INTO JOYNER ROAD (ISIPINGO WEST) AT THE JUNCTION TURN LEFT INTO JEFFELS AND TURN RIGHT INTO WILCOX. AT THE NEXT ROBOT DRIVE PAST INTERSECTION WITH BALTEX AND PROCEED PAST ROBOT INTERSECTION WITH STROUD INTO R102 ISIPINGO RAIL. TURN LEFT INTO OLD MAIN ROAD TO REUNION. DRIVE TO ROBOT M80 UMLAZI AND TURN LEFT FOR ABOUT 100 METRES DROP PASSENGERS. TURN BACK INTO M30 AND PROCEED TO ROBOT NEXT TO GLEBLANDS HOSTELS (R102) AND PROCEED ALONG PENDLEBURY TO SWINTON ROAD TAXI RANK (WEMA).



LGKZNG13-2022-JUN

REGION: ALL

12.38 2206LS3100LI10054965 - 37. WEMA TO UMTATA.

FROM DURBANS MARKET ROAD TURN INTO M4 SOUTH COAST, PROCEED TO THE № SOUTH COAST BOUND FREEWAY. TRAVEL PAST DURBAN AIRPORT, AMANZIMTOTI, UMKOMAAS, SCOTTBURGH, SEZELA, HIBBERDENE AND PORT SHEPSTONE TURN INTO № PASS MARBURG, PADDOCK, IZINGOLWENI, HARDING PROCEED ALONG № PAST MOUNT AYLIFF, MOUNT FRERE, QUMBU, TSOLO AND TURN INTO UMTATA TAXI RANK DROP PASSENGERS.

RETURN

FROM UMTATA TAXI RANK PICK UP PASSENGERS AND TURN BACK INTO **N** TRAVEL ALONG SAME ROUTE TO DURBAN INTERNATIONAL AIRPORT. TURN INTO JOYNER ROAD (ISIPINGO WEST) AT THE JUNCTION TURN LEFT INTO JEFFELS AND TURN RIGHT INTO WILCOX. AT THE NEXT ROBOT DRIVE PAST INTERSECTION WITH BALTEX AND PROCEED PAST ROBOT INTERSECTION WITH STROUD INTO RIGU SIPINGO RAIL. TURN LEFT INTO OLD MAIN ROAD TO REUNION. DRIVE TO ROBOT M30 UMLAZI AND TURN LEFT FOR ABOUT 100 METRES DROP PASSENGERS. TURN BACK INTO M30 AND PROCEED TO ROBOT NEXT TO GLEBLANDS HOSTELS (R102) AND PROCEED ALONG PENDLEBURY TO SWINTON ROAD TAXI RANK (WEMA).

12.39 21004R21004R00054966 - WEMA TO MZAMBA

FROM DURBAN'S MARKET ROAD TURN INTO M4 SOUTH COAST, PROCEED TO THE N2 SOUTH COAST BOUND FREEWAY. TRAVEL PAST DURBAN AIRPORT, AMANZIMTOTI, UMKOMAAS, SCOTTBURGH, SEZELA, HIBBERDENE AND PORT SHEPSTONE TURN INTO R51. TRAVEL PAST MARGATE AIRPORT, MARGATE, PORT EDWARD, UMTAMVUNA RIVER, MITCHEL BRIDGE, WILD COAST SUN INTERNATIONAL HOLIDAY RESORT, SEA VIEW STORE (DROP PASSENGERS, NTLAKWE (DROP PASSENGERS), QOTYANA (DROP PASSENGERS) AND TURN LEFT/RIGHT INTO TAXI RANK.

RETURN

FROM MZAMBA TAXI RANK INTO R61 TOWARDS PORT EDWARD. PICK UP PASSENGERS TRAVELING TO DURBAN AT THE FOLLOWING POINTS: QOTYANA, NTLAKWE, REDOUBT, LUKHOLO, GUMZANA OFF RAMP, SEA VIEW STORE, WILD COAST SUN AND CROSS UMTAMVUNAS MITCHEL BRIDGE, TRAVEL PAST THE FOLLOWING PLACES PORT EDWARD, MARGATE, MARGATE AIRPORT AND PORT SHEPSTONE TURN INTO BEFREEWAY. TRAVEL PASS HIBBERDENE, SEZELA, SCOTTBURGH, UMKOMAAS, AMANZIMTOTI, DURBAN AIRPORT. TURN INTO JOYNER ROAD (ISIPINGO WEST) AT THE PUNCTION TURN LEFT INTO JEFFELS AND TURN RIGHT INTO WILCOX. AT THE NEXT ROBOT DRIVE PAST INTERSECTION WITH STROUD INTO RIQ2 ISIPINGO RAIL. TURN LEFT INTO OLD MAIN ROAD TO REUNION. DRIVE TO ROBOT MS0 UMLAZI AND TURN LEFT FOR ABOUT 100 METRES DROP PASSENGERS. TURN BACK INTO M30 AND PROCEED TO ROBOT NEXT TO GLEBLANDS HOSTELS (R102) AND PROCEED ALONG PENDLEBURY TO SWINTON ROAD TAXI RANK (WEMA).

12.40 21004R2100HE10054967 - WEMA TO PORT SHEPSTONE

FROM DURBANS MARKET ROAD TURN INTO M4 SOUTH COAST, PROCEED TO THE Nº SOUTH COAST BOUND FREEWAY. TRAVEL PAST DURBAN AIRPORT, AMANZIMTOTI, UMKOMAAS, SCOTTBURGH, SEZELA, HIBBERDENE. TURN INTO RIO2 A AND PROCEED PAST UMZUMBE, PUMULA, MELVILLE, BANANA BEACH, SUNWICH PORT, ANERLEY, SOUTH PORT, SEA PARK, UMTENTWENI. TRAVEL ALONG MARINE DRIVE, OLSO BEACH, SHELLY BEACH, S MITCHEALS, UVUNGO. MANABA (MARINE DRIVE), RAMSGATE, SANLAMEER, TRAFALGAR, PALM BEACH, PROCEED ALONG IZINGOLWENI ROAD TO BRAEMER STORE, MUNSTER, GLEMMORE BEACH, LEISURE BAY, PORT EDWARD, WILD COAST SUN, CARRIBEAN ESTATE, MZAMBA CRAFT VILLAGE AND RETURN TO PORT SHEPSTONE (TAXI/RYDER STREET RANK). PROCEED INTO Nº TOLL ROAD TO DURBAN. TURN INTO JOYNER ROAD (ISIPINGO WEST) AT THE JUNCTION TURN LEFT INTO JEFFELS AND TURN RIGHT INTO WILCOX. AT THE NEXT ROBOT DRIVE PAST INTERSECTION WITH BALTEX AND PROCEED PAST ROBOT INTERSECTION WITH STROUD INTO RIO2 ISIPINGO RAIL. TURN LEFT INTO OLD MAIN ROAD TO REUNION. DRIVE TO ROBOT M30 UMLAZI AND TURN LEFT FOR ABOUT 100 METRES DROP PASSENGERS. TURN BACK INTO M30 AND PROCEED TO ROBOT NEXT TO GLEBLANDS HOSTELS (R102) AND PROCEED ALONG PENDLEBURY TO SWINTON ROAD TAXI RANK (WEMA).

12.41 | 2206LS3203GK10054968 - WEMA TO PORT ST JOHNS

FROM DURBANS MARKET ROAD TURN INTO M4 SOUTH COAST, PROCEED TO THE N2 SOUTH COAST BOUND FREEWAY. TRAVEL PAST DURBAN AIRPORT, AMANZIMTOTI, UMKOMAAS, SCOTTBURGH, SEZELA, HIBBERDENE AND PORT SHEPSTONE TURN INTO N61. TRAVEL PAST MARGATE AIRPORT, MARGATE, PORT EDWARD, UMTAMVUNA RIVER, MITCHEL BRIDGE, WILD COAST INTERNATIONAL HOLIDAY RESORT, SEA VIEW STORE (DRO PASSENGERS) GUMZANA OFF RAMP (DROP PASSENGERS), LUKHOLO (DROP PASSENGERS), REDOUBT (DROP PASSENGERS), NTLAKWE (DROP PASSENGERS), OOTYNA (DROP PASSENGERS) AND TURN LEFT/RIGHT INTO BIZANA TAX RANK AND DROP PASSENGERS VIA NOMLACU AND LUDEKE HALT, MAGUSHENI (DROP PASSENGERS), TILENZI HALT (DROP PASSENGERS), MARASHU (DROP PASSENGERS), GIGCAU TRAINING SCHOOL (DROP PASSENGERS), ESIPHAQENI (DROP PASSENGERS) PROCEED AND TURN INTO FLAGSTAFF TAXI RANK AND DROP PASSENGERS.

RETURN

TURN INTO JOYNER ROAD (ISIPINGO WEST) AT THE JUNCTION TURN LEFT INTO JEFFELS AND TURN RIGHT INTO WILCOX. AT THE NEXT ROBOT DRIVE PAST INTERSECTION WITH BALTEX AND PROCEED PAST ROBOT INTERSECTION WITH STROUD INTO RIO2 ISIPINGO RAIL. TURN LEFT INTO OLD MAIN ROAD TO REVINION. DRIVE TO ROBOT M30 UMIAZI AND TURN LEFT FOR ABOUT 100 METRES DROP PASSENGERS. TURN BACK INTO M30 AND PROCEED TO ROBOT NEXT TO GLEBLANDS HOSTELS (R102) AND PROCEED ALONG PENDLEBURY TO SWINTON ROAD TAXI RANK (WEMA).

12.42 2206LS3100KI10054970 - WEMA TO TABANKULU.

FROM DURBANS MARKET ROAD TURN INTO M4 SOUTH COAST, PROCEED TO THE № SOUTH COAST BOUND FREEWAY. TRAVEL PAST DURBAN AIRPORT, AMANZIMTOTI, UMKOMAAS, SCOTTBURGH, SEZELA, HIBBERDENE AND PORT SHEPSTONE. TRAVEL PAST IZINGOLWENI, HARDING, KOKSTAD, MT. AYLIFF AND NEAR SUGAR BUSH TURN LEFT TO TABANKULU TAXI RANK.

FROM TABANKULU TAXI RANK PICK UP PASSENGERS TO DURBAN. PROCEED TO ISIPINGO. TURN INTO JOYNER ROAD (ISIPINGO WEST) AT THE JUNCTION TURN LEFT INTO JEFFELS AND TURN RIGHT INTO WILCOX. AT THE NEXT ROBOT DRIVE PAST INTERSECTION WITH BALTEX AND PROCEED PAST ROBOT INTERSECTION WITH STROUD INTO RIO2 ISIPINGO RAIL. TURN LEFT INTO OLD MAIN ROAD TO REUNION. DRIVE TO ROBOT M80 UMLAZI AND TURN LEFT FOR ABOUT 100 METRES DROP PASSENGERS. TURN BACK INTO M80 AND PROCEED TO ROBOT NEXT TO GLEBLANDS HOSTELS (R102) AND PROCEED ALONG PENDLEBURY TO SWINTON ROAD TAXI RANK (WEMA).



LGKZNG13-2022-JUN

REGION: ALL

1) Application Number: APP0140832

Applicant: SB MAKHANYELA ID NO. 5510285345081 3)

Association: MLABA & MKHIZWANE TAXI ASSOCIATION

Existing Licence Holder: NOT APPLICABLE **ID NO.** NOT APPLICABLE 5)

7) Type of application: NEW OPERATING LICENCE

Vehicle Type: MINIBUS TAXI 9)

Region: DURBAN WEST 11)

2) Gazette Number: LGKZNG13-2022-JUN

Applicant Address: 4) PO BOX 344 WYEBANK KWA ZULU NATAL KWA-ZULU NATAL 3610

Existing Licence Holder Address: NOT APPLICABLE 6)

8) Operating Licence Number: LGKZN1503000213

10) 1 X 9-16 (SEATED) + 0 (STANDING)

2206RK2206RK00050297 - NO 9 TAXI RANK TO PINETOWN.

FROM TAXI RANK ON D1002, TURN RIGHT D1002 BECOMING D1004, TURN LEFT R103 PASS BOTHAS HILL, HILLCREST, TURN LEFT M13, PASS GILLITS, MAYTIME STORES, FIELDS HILL, TURN LEFT OLD MAIN ROAD, TURN RIGHT ANDERSON ROAD, TURN LEFT STANFIELD LANE TURN HILL STREET TAXI RANK AND RETURN TO NO. 9 ON THE SAME ROUTE.

12.2 2206RK2206RK00050298 - NO 9 TAXI RANK TO PINETOWN

FROM TAXI RANK ON D1002, TURN LEFT D1002, TURN LEFT P423, TURN LEFT EDDY HAGEN DRIVE, TURN AROUND AT CATO RIDGE ABATTOIR, PROCEED ON EDDY HAGEN DRIVE, TURN LEFT P1-3 TURN RIGHT P245, TURN RIGHT P385, TURN LEFT N3, TURN LEFT OLD MAIN ROAD, TURN RIGHT ANDERSON ROAD, TURN LEFT STANFIELD LANE, TURN RIGHT HILL STREET TAXI RANK AND RETURN TO NO.9 ON THE SAME ROUTE.



REGION: ALL

LGKZNG13-2022-JUN

Application Number: APP0140910 1)

Applicant: DEREK PATHER 3)

ID NO. 6107295191081 Association: SOUTH & NORTH BEACH ADDINGTON TAXI

ASSOCIATION

Existing Licence Holder: NOT APPLICABLE ID NO. NOT APPLICABLE 5)

Type of application: NEW OPERATING LICENCE 7)

Vehicle Type: MINIBUS TAXI 9)

Region: DURBAN CENTRAL 11)

Gazette Number: LGKZNG13-2022-JUN 2)

Applicant Address: 4) 24 GLENEAGLES DRIVE DURBAN NORTH 4051

Existing Licence Holder Address: NOT APPLICABLE 6)

Operating Licence Number: LGKZN1303001287 8)

1 X 9-16 (SEATED) + 0 (STANDING) 10)

21004R239JGS00142027 - ADDINGTON HOSPITAL (RANK112) TO BEREA ROAD.
FROM RANK (112A) ON ERSKINE TERRACE ADDINGTON HOSPITAL, LEFT INTO RUTHERFORD STREET PICK AND DROP, RIGHT INTO GILLESPIE STREET PICK UP DROP, LEFT INTO BOSCOMBE PLACE AND ONTO MONTY NAICKER, PICK UP AND DROP ALONG THE WAY. RIGHT INTO STALWART SIMELANE PICK UP AND DROP OFF, LEFT INTO BOYD OFF, LEFT INTO BOYD DROP OFF, LEFT INTO BOYD OFF, LEFT INTO BOYD OFF, LEFT INTO BOYD OFF, LEFT INTO BOYD OFF OPPOSITE BEREA CENTRE ON KING DINIZULU ROAD. RETURN TRIP FROM BEREA ROAD TO RANK 112 A ADDINGTON HOSPITAL FROM BEREA ROAD (KING DINIZULU ROAD) OPPOSITE BEREA CENTRE, ONTO PIXLEY KASEME STREET, RIGHT INTO MAHATMA GHANDI ROAD, LEFT INTO BELL STREET, LEFT INTO PRINCE STREET RIGHT INTO SOUTH BEACH AVENUE, LEFT INTO ERSKINE TERRACE INTO RANK 112A AT ADDINGTON HOSPITAL. PICKING UP AND DROPPING OFF ALONG THE WAY.

12.2 2206LS2206LS00142039 - BLUE LAGOON 112C TO BEREA ROAD THROUGH ST ANDREWS.

FROM RANK 112C ON SNELL PARADE, INTO SUNCOAST CASINO THE DESIGNATED STOP, PICK UP AND DROP OFF, LEFT INTO SNELL PARADE, RIGHT INTO ARGYLE, LEFT INTO PLAYFAIR ROAD, RIGHT INTO SANDOWN ROAD, PICK UP AND DROP OFF, LEFT INTO SOL HARRIS CRESCENT, LEFT INTO SOMTSEU ROAD, RIGHT INTO PLAYFAIR LEFT INTO K E MASINGA ROAD, RIGHT INTO BOSCOMBE, LEFT INTO GILLESPIE STREET, RIGHT INTO PLAYFAIR, RIGHT INTO DR. PRIXLEY KASEME ROAD, LEFT INTO MAHATMA GHANDI, RIGHT INTO ANTON LEMBEDE, LEFT INTO BROAD STREET, RIGHT INTO STANDREW?S STREET, STOP AT THE DESIGNATED STOP AREA, THEN LEFT INTO JOSEPH NDULI, LEFT INTO ANTO LEMBEDE STREET, ONTO RANK 112B. PICKING UP AND DROPPING OFF ALONG THE WAY ON DESIGNATED AREAS.

RETURN: FROM RANK 1128 IN BEREA ROAD (KING DINIZULU ROAD), PICK UP AND DROP OFF, RIGHT INTO PARK STREET PICK UP AND DROP OFF, RIGHT INTO PARK STREET PICK UP AND DROP OFF, RIGHT INTO PARK STREET, PICK UP AND DROP OFF, RIGHT INTO PARK STREET, STOP AT THE DESIGNATED STOP FOR PICK UP?S AND DROP OFF?S, LEFT INTO JOSEPH NDULI STREET, RIGHT INTO DR PIXLEY KASEME DROP OFF AND PICK UP ALONG THE WAY, LEFT INTO GILLESPIE STREET, RIGHT INTO BOSCOMBE PLACE, LEFT INTO K.E MASINGA ROAD, RIGHT INTO PLAYFAIR ROAD, LEFT INTO SOMTSEU ROAD, RIGHT INTO SOL HARRIS CRESCENT, RIGHT INTO SANDOWN ROAD, LEFT INTO PLAYFAIR ROAD, RIGHT INTO ARGYLE ROAD, LEFT INTO SNELL PARADE, RIGHT INTO DESIGNATED STOP AT SUNCOAST CASINO, THEN RIGHT INTO SNELL PARADE, LEFT INTO RANK 12C. PICKING UP AND DROPPING OFF ALONG THE WAY.

ALTERNATIVE BOUTE

ALTERNATIVE ROUTE
FROM 112C BLUE LAGOON THROUGH PINE STREET TO BEREA ROAD (KING DINIZULU) FROM RANK 112C ON SNELL PARADE, INTO SUN COAST CASINO
THE DESIGNATED STOP, PICK UP AND DROP OFF, LEFT INTO SNELL PARADE, RIGHT INTO ARGYLE, LEFT INTO PLAYFAIR ROAD, RIGHT INTO SANDOW
ROAD, PICK UP AND DROP OFF, LEFT INTO SOL HARRIS CRESCENT, LEFT INTO SOMTSEU ROAD, RIGHT INTO PLAYFAIR, LEFT INTO KE MASINGA
ROAD, RIGHT INTO BOSCOMBE, ONTO MONTY NAICKER STREET, RIGHT INTO JOSEPH NDULI STREET, LEFT INTO DAVID WEBSTER STREET, RIGHT
INTO JULIUS NYERERE AVENUE, ONTO CENTENARY ROAD, LEFT INTO STEVE BIKO ROAD, LEFT INTO BOTANIC GARDENS ROAD, LEFT INTO KING
DINIZULU, DROPPING OFF ALONG THE WAY.

ILL. OTHER, PICKING UP AND DROPPING OFF ALONG THE WAY. LEFT INTO DR. PIXLEY KASEME, LEFT INTO GILLESPIE STREET, RIGHT INTO BOSCOMBE PLACE, PICKING UP AND DROPPING OFF ALONG THE WAY. LEFT INTO K.E MASINGA ROAD, RIGHT INTO PLAYFAIR ROAD, LEFT INTO SOMTSEU, RIGHT ROAD.

ROAD.

12.3 2206LS2206LS00142041 - RANK 112B BEREA ROAD TO 112A ADDINGTON HOSPITAL.

FROM RANK 112B IN BEREA ROAD (KING DINIZULU), PICK UP AND DROP OFF, RIGHT INTO PARK STREET PICK UP AND DROP OFF, RIGHT INTO
ALEXANDER STREET, LEFT INTO ST ANDREWS STREET, STOP AT THE DESIGNATED STOP FOR PICK UPS AND DROP OFFS, LEFT INTO JOSEPH NDULI
STREET, RIGHT INTO DR. PIXLEY KASEME DROP OFF AND PICK UP ALONG THE WAY, RIGHT INTO MAHATMA, GHANDI ROAD, THEN LEFT BELL STREET
LEFT INTO PRINCE STREET, RIGHT INTO SOUTH BEACH AVENUE, LEFT INTO ERSKINE TERRACE, ONTO RANK12A ADDINGTON HOSPITAL. PICK UP AND DROP OFF ALONG THE WAY

. RETURN: FROM RANK 112A ON ERSKINE TERRACE ADDINGTON HOSPITAL, LEFT INTO RUTHERFORD STREET PICK AND DROP, RIGHT INTO GILLESPIE STREET PICK AND DROP, LEFT INTO DR. PIXLEY KASEME, LEFT INTO MAHATMA GHANDI, RIGHT INTO ANTON LEMBEDE, RIGHT INTO JULIUS NYERERE AVENUE, PICK UP AND DROP OFF, LEFT INTO M.L SULTAN, LEFT INTO STEVE BIKO, LEFT INTO BOTANIC GARDENS ROAD PICK UP AND DROP OFF, LEF INTO KING DINIZULU ROAD PICK UP AND DROP OFF OPPOSITE BEREA CENTRE ON BEREA ROAD (KING DINIZULU ROAD)

2206.S2206.S00142044 - RANK 112B BEREA ROAD TO RANK 112B LEAGOOD
FROM RANK 112B IN BEREA ROAD (KING DINIZULU ROAD), PICK UP AND DROP OFF, RIGHT INTO PARK STREET PICK UP AND DROP OFF, RIGHT INTO
ALEXANDER STREET, LEFT INTO ST ANDREWS STOP AT THE DESIGNATED STOP FOR PICK UPS AND DROP OFFS, LEFT INTO JOSEPH NDULI STREET,
RIGHT INTO DR PIXLEY KASEME DROP OFF AND PICK UP ALONG THE WAY, LEFT INTO GILLESPIE STREET, RIGHT INTO BOSCOMBE PLACE, LEFT INTO
K.E MASINGA ROAD, RIGHT INTO PLAYFAIR ROAD, LEFT INTO SOMTSEU ROAD, RIGHT INTO SOL HARRIS CRESCENT, RIGHT INTO SANDOWN ROAD,
LEFT INTO PLAYFAIR ROAD, RIGHT INTO ROAD, RIGHT INTO SNELL PARADE, LEFT INTO SNELL PARADE, LEFT INTO SNELL PARADE, LEFT INTO RANK112C.

HE LUHN
FROM RANK 112C ON SNELL PARADE, INTO SUNCOAST CASINO THE DESIGNATED STOP, PICK UP AND DROP OFF, LEFT INTO SNELL PARADE, RIGHT
INTO ARGYLE, LEFT INTO PLAYFAIR ROAD, RIGHT INTO SANDOWN ROAD, PICK UP AND DROP OFF, LEFT INTO SOL HARRIS CRESCENT LEFT INTO
SOMTSEU ROAD, RIGHT INTO PLAYFAIR, LEFT INTO K.E MASINGA ROAD, RIGHT INTO BOSCOMBE, LEFT INTO GILLESPIE STREET, RIGHT INTO
PLAYFAIR RIGHT INTO DR. PIXLEY KASEME ROAD, LEFT INTO MAHATMA GHANDI, RIGHT INTO ANTON LEMBEDE, LEFT INTO BROAD STREET, RIGHT
INTO ST ANDREWS STREET, STOP AT DESIGNATED STOP AREA, THEN LEFT INTO JOSEPH NDULI, LEFT INTO ANTON LEMBEDE STREET, RIGHT INTO
JULIUS NYERERE AVENUE, RIGHT INTO DR. PIXLEY KASEME STREET, ONTO RANK112B.



LGKZNG13-2022-JUN

REGION: ALL

Application Number: APP0140918 1)

Applicant: S AYOB 3)

ID NO. 6907015161086
Association: PHOENIX TAXI ASSOCIATION

Existing Licence Holder: NOT APPLICABLE 5)

ID NO. NOT APPLICABLE

Type of application: NEW OPERATING LICENCE

Vehicle Type: MINIBUS TAXI 9)

Region: GREATER NORTH 11)

Gazette Number: LGKZNG13-2022-JUN 2)

Applicant Address: 4) 118 B HENDRY ROAD OVERPORT DURBAN 4091

Existing Licence Holder Address: 6)

Operating Licence Number: 1356018 8)

10) 1 X 9-16 (SEATED) + 0 (STANDING)

KZPRERC2759398 - PHOENIX INNER CIRCLE ROUTE UNIT 1 - UNIT 13 12.1

NZPHERIOZ/39398 - PHOENIX INNER CIRCLE HOUT E UNIT 1 - UNIT 13
FROM PHOENIX TAXI RANK NO.86 INTO PANDORA ROAD, PICK UP PASSENGERS, LEFT TO LONGCROFT ROAD, PICK UP PASSENGERS, RIGHT TO PHOENIX HIGHWAY, PICK UP PASSENGERS, RIGHT TO LONG BURY, PICK UP PASSENGERS, CROSS PHOENIX HIGHWAY TO LENHAM DRIVE PICK UP PASSENGERS, LEFT TO FERNHAM DRIVE PICK UP PASSENGERS, LEFT TO HUNSLET DRIVE PICK UP PASSENGERS, LIGHT TO ABERDARE DRIVE PICK UP PASSENGERS RIGHT TO PHOENIX HIGHWAY, PICK UP PASSENGERS TO HILLHEAD DRIVE RIGHT TO WHITE HOUSE AND RETURN TO PHOENIX ON THE SAME ROUTE.

12.2

KZPRERC2759447 - INNER CIRCLE UNIT 1, 2, 3, 4, 7 AND 8
FROM PHOEMIX TAXI RANK NO.86, LEFT TO LONGCROFT PICK UP PASSENGERS, RIGHT TO PHOENIX HIGHWAY PICK UP PASSENGERS, RIGHT TO
RIDGECRORT DRIVE PICK UP PASSENGERS, RIGHT TO LONGBURRY DRIVE PICK UP PASSENGERS, LEFT TO CROFTBURY DRIVE PICK UP
PASSENGERS, LEFT TO EASTBURY DRIVE PICK UP PASSENGERS, RIGHT TO WHITE HOUSE SHOPPING CENTRE. FROM WHITE HOUSE SHOPPING
CENTRE INTO R103 LEFT INTO PHOENIX HIGHWAY, LEFT TO GREENBURY DRIVE, LEFT TO DALEVIEW DRIVE, LEFT TO STONEBRIDGE DRIVE, LEFT TO
RISEGATE DRIVE, LEFT TO STONEBRIDGE DRIVE AGAIN, RIGHT TO GREENBURY DRIVE, LEFT TO TOWER ROAD, LEFT TO CARDINAL ROAD, RIGHT TO
STONEBRIDGE DRIVE, LEFT TO ACARA STREET, LEFT TO STONEBRIDGE DRIVE, LEFT TO PHOENIX HIGHWAY, RIGHT TO PANDORA INTO PHOENIX
DI A7A TAYL DANK NORG

KZPRERC2759496 - INNER CIRCLE UNIT 1, 2, 3, 4, 5, 6, 7, 8, 9, 10, 11, 12 AND 13
FROM PHOENIX TAXI RANK NO. 86 TO PANDORA ROAD, RIGHT TO LONGCROFT PICK UP PASSENGERS, RIGHT TO LONGBURY DRIVE PICK UP
PASSENGERS, INTO LENHAM DRIVE PICK UP PASSENGERS, LEFT TO WHETSTONE DRIVE, PICK UP PASSENGERS, LEFT TO BROOKSTONE DRIVE PICK
UP PASSENGERS AND RETURN AT THE CLINIC, PICK UP PASSENGERS, LEFT TO FERNHAM DRIVE PICK UP PASSENGERS, LEFT TO PHOENIX
INDUTRIAL PARK PICK UP PASSENGERS RIGHT TO PHOENIX HIGHWAY PICK UP PASSENGERS LEFT TO CLAYFIELD DRIVE PICK UP PASSENGERS, LEFT
TO CRANBROOK DRIVE PICK UP PASSENGERS, RIGHT TO ROCKFORD DRIVE, LETT TO REDBURY DRIVE, LEFT TO RUSTON PLACE PICK UP
PASSENGERS, LEFT TO PHOENIX HIGHWAY PICK UP PASSENGERS, RIGHT TO RO3 INTO WHITE HOUSE AND RETURN ON THE SAME ROUTE. 12.3

KZPRERC2759545 - INNER CIRCLE UNTI 13, 14, 15 AND 16
FROM PHOENIX PLAZA TAXI RANK NO.86, RIGHT TO PANDORA STREET PICK UP PASSENGERS, RIGHT TO PHATHEON STREET PICK UP PASSENGERS, RIGHT TO J G CHAMPION DRIVE PICK UP PASSENGERS, RIGHT TO BRAISFORD AVENUE PICK UP PASSENGERS, INTO TATFORD AVENUE PICK UP PASSENGERS, LEFT TO RUFFORD AVENUE PICK UP PASSENGERS, LEFT TO RUFFORD AVENUE PICK UP PASSENGERS, LEFT TO NORTHCROFT AVENUE PICK UP PASSENGERS, LEFT TO SURFORD AVENUE PICK UP PASSENGERS RIGHT TO LENHAM DRIVE PICK UP PASSENGERS, LEFT TO NORTHCROFT AVENUE PICK UP PASSENGERS RIGHT TO NEDLEN 12.4 UP PASSENGERS, LEFT TO NORTHCROFT AVENUE PICK UP PASSENGERS LEFT TO AVELEN CRESCENT PICK UP PASSENGERS RIGHT TO NEDLEN ROAD PICK UP PASSENGERS, LIGHT TO SELEEN CRESCENT PICK UP PASSENGERS, LEFT TO NORTHCROFT DRIVE PICK UP PASSENGERS, LEFT TO ESLEEN CRESCENT PICK UP PASSENGERS, LEFT TO ESLEEN CRESCENT PICK UP PASSENGERS, LIGHT TO ESLEEN CRESCENT PICK UP PASSENGERS, LIGHT TO WESTHAM DRIVE, PICK UP PASSENGERS, LIGHT TO WESTHAM BOAD PICK UP PASSENGERS, LEFT TO IVERHAM ROAD PICK UP PASSENGERS OF MESTHAM ROAD PICK UP PASSENGERS LIGHT TO WESTHAM ROAD PICK UP PASSENGERS NOT TURN BACK AT KWAMAMBA STORES ON WESTHAM ROAD, PICK UP PASSENGERS LIGHT TO WESTHAM ROAD, PICK UP PASSENGERS RIGHT TO TO TOTTENHAM PLACE, PICK UP PASSENGERS LIGHT TO TO TOTTENHAM PLACE, PICK UP PASSENGERS LIGHT TO WESTHAM, LIGHT TO TWICKENHAM PLACE PICK UP PASSENGERS LIGHT TO LIGHTAM, LIGHT TO WESTHAM ROAD PICK UP PASSENGERS LIGHT TO HEXAM, LIGHT TO WESTHAM ROAD PICK UP PASSENGERS LIGHT TO HEXAM, LIGHT TO WESTHAM ROAD PICK UP PASSENGERS LIGHT TO LIGHTAM PLACE, PICK UP PASSENGERS LIGHT TO PASSENGERS LIGHT TO PHASSENGERS LIGHT TO PASSENGERS LIGHT TO PHASSENGERS LIGHT TO PHASSENGERS LIGHT TO PHOENIX PLAZA TAXI RANK NO86.

KZPRERC2759594 - PALM VIEW ROUTE INNER CIRCLE UNIT 20, 21, 23 AND 25
FROM PHOENIX PLAZA TAXI RANK NO.86 LEFT TO PERGUSUS ROAD PICK UP PASSENGERS, RIGHT TO PHOENIX HIGHWAY PICK UP PASSENGERS,
LEFT TO HANNAFORD DRIVE PICK UP PASSENGERS, RIGHT TO CANEHAVEN DRIVE PICK UP PASSENGERS, RIGHT TO JG CHAMPION DRIVE PICK UP
PASSENGERS, LEFT TO PALMVIEW DRIVE PICK UP PASSENGERS, RIGHT TO TRENANCE PARK DRIVE PICK UP PASSENGERS, LEFT TO CENTRAL PARK
DRIVE PICK UP PASSENGERS LEFT TO PALMVIEW DRIVE PICK UP PASSENGERS RIGHT TO JG CHAMPION DRIVE PICK UP PASSENGERS, LEFT TO
CANEHAVEN DRIVE PICK UP PASSENGERS, LEFT TO HANNAFORD DRIVE PICK UP PASSENGERS RIGHT TO PHOENIX HIGHWAY PICK UP PASSENGERS
LEFT TO LONGCROFT, RIGHT TO PANDORA ROAD TO PHOENIX TAXI RANK NO86 IN PHOENIX PLAZA. 12.5

KZPRERC2759643 - TERRANCE MANOR ROUTE UNTI 15, 19, 20, 23 AND 24
FROM PHOENIX PLAZA RAIN NO.86 PICK UP PASSENGERS, RIGHT TO PANDORA ROAD PICK UP PASSENGERS RIGHT TO PHARTHENON STREET PICK
UP PASSENGERS RIGHT TO CHARTFORD DRIVE PCICK UP PASSENGERS, RIGHT TO CHARTFORD DRIVE PICK UP PASSENGERS, LEFT TO SUNFORD
DRIVE PICK UP PASSENGERS, RIGHT TO ALLENFORD DRIVE PICK UP PASSENGERS, LEFT TO DIPSIDE ROAD PICK UP PASSENGERS, LEFT TO
ANNAFORD DRIVE PICK UP PASSENGERS, LEFT TO CANCHAVEN DRIVE PICK UP PASSENGERS, INTO BROOKDALE DRIVE PICK UP PASSENGERS,
LEFT TO CARDHAM DRIVE AND RETURN ON CARDHAM DRIVE TO JOIN CRESTBROOK DRIVE, LEFT TO PALMVIEW DRIVE PICK UP PASSENGERS,
TO TENANCE PARK DRIVE PICK UP PASSENGERS, RIGHT TO CRESTBROOK DRIVE PICK UP PASSENGERS, LEFT TO BROOKDALE DRIVE PICK UP PASSENGERS TO CANCHAVEN DRIVE
PICK UP PASSENGERS, RIGHT TO CRESTBROOK DRIVE PICK UP PASSENGERS, LEFT TO BROOKDALE DRIVE PICK UP PASSENGERS TO CANCHAVEN DRIVE
PICK UP PASSENGERS, RIGHT TO HANNAFORD DRIVE PICK UP PASSENGERS, RIGHT TO PHOENIX HIGHWAY, PICK UP PASSENGERS, LEFT TO
LONGCROFT, RIGHT TO PANDORA STREET TO PHOENIX TAXI RANK NO86 IN PHOENIX PLAZA. 12.6

KZPRERC2759692 - UNIT 17, 18, 19, 20, 21 AND 22
FROM PHOENIX TAXI RANK NO.86 IN PHOENIX PLAZA, PICK UP PASSENGERS, LEFT TO PARTHENON PICK UP PASSENGERS, RIGHT TO PHOENIX HIGHWAY PICK UP PASSENGERS, LEFT TO STANMORE DRIVE PICK UP PASSENGERS, LEFT TO GROVE END DRIVE PICK UP PASSENGERS, LEFT TO RUDMORE DRIVE PICK UP PASSENGERS, LEFT TO FORESTHAVEN DRIVE PICK UP PASSENGERS, RIGHT TO VIEWHAVEN DRIVE PICK UP PASSENGERS LEFT TO GANEHAVEN DRIVE PICK UP PASSENGERS, LEFT TO FOREST HAVEN DRIVE PICK UP PASSENGERS HAVEN DRIVE PICK UP PASSENGERS, LEFT TO FOREST HAVEN DRIVE PICK UP PASSENGERS, RIGHT TO HANNAFORD DRIVE PICK UP PASSENGERS, RIGHT TO PHOENIX HIGHWAY, PICK UP PASSENGERS, RIGHT TO LONGCROFT, RIGHT TO PANDORA ROAD TO PHOENIX TAXI PANKIN DEVORING PLASSENGERS. 12.7 TAXI RANK IN PHOENIX PLAZA.



LGKZNG13-2022-JUN

REGION: ALL

12.8

KZPRERC2759741 - PHOENIX TO VERULAM
FROM PHOENIX PLAZA TAXI RANK NO36 TOPHOENIX HIGHWAY PCIK UP PASSENGER, TO RANK NO103 PICK UP PASSENGERS, RIGHT TO
WHITEHOUSE PICK UP POINT, PICK UP PASSENGERS CONTINUE TO MT EDGECOMBE PICK UP POINT PICK UP PASSENGERS CONTINUE ON R03, LEFT
TO M27 (JABU NGCOBO DRIVE) INTO IRELAND STREET VERULAM AND RETURN ON THE SAME ROUTE.

STREET TAXI RANK IN VERULAM.

RETURN ROUTE

FROM IRELAND STREET TAXI RANK IN VERULAM, INTO M27 (JABU NGCOBO) RIGHT TO OLD MAIN ROAD, RIGHT TO PHOENIX PLAZA TAXI RANK IN PHOENIX PLAZA.

12.9 KZPRERC2759790 - PHOENIX TO MT EDGECOMBE

FROM PHOENIX TAXI RANK NO.86 IN PHOENIX PLAZA PICK UP PASSENGERS LEFT TO PANDORA STREET PICK UP PASSENGERS LEFT TO PARTHENON PICK UP PASSENGERS RIGHT TO PHOENIX HIGHWAY PICK UP PASSENGERS RIGHT TO SIPHOSETHU ROAD, LEFT TO FLANDERS DRIVE TO FLANDERS MALL IN MT. EDGECOMBE AND RETURN TO PHOENIX PLAZA TAXI RANK NO86 IN PHOENIX PLAZA ON THE SAME ROUTE.

KZPRERC2759839 - PHOENIX TO DURBAN 12.10

INZPHENIZ/198639 - PHUENIX TO DUHBAN
FROM PHOENIX TAXI RANK NO.86 IN PHOENIX PLAZA PICK UP PASSENGERS, LEFT TO PANDORA STREET PICK UP PASSENGERS, LEFT TO
PARTHENON PICK UP PASSENGERS, RIGHT TOPHOENIX HIGHWAY PICK UP PASSENGERS, RIGHT TO R0.2, LEFT TO SIPHOSETHU ROAD, LEFT TO
FLANDERS DRIVE, INTO M41, RIGHT INTO BRAMFISHER ROAD, LEFT TO SOLDIERS WAY LEFT TO DENNIS HURLEY STREET, LEFT TO INGCUCE STREET
LEFT TO A B XUMA STREET INTO RANK NO79 IN DURBAN.
RANK 39 IN DURBAN

FROM BRAMFISHER ROAD LEFT TO GREY STREET LEFT TO PRINCE EDWARD STREET TO RANK NO39 IN DURBAN AND RETURN TO PHOENIX.

RANK 57 IN DURBAN
FROM JULIUS NYERERE AVENUE RIGHT TO MARKET ROAD RIGHT TO JOHANNES NKOSI STREET TO RANK57 IN DURBAN AND RETURN TO PHOENIX. RANK 250 IN DURBAN FROM BRAMFISHER ROAD INTO DAVID WEBSTER STREET RIGHT TO JULIUS NYERERE AVENUE, RIGHT TO MARKET ROAD TAXI RANKNQ250 AND

RETURN TO PHOENIX



LGKZNG13-2022-JUN

REGION: ALL

Application Number: APP0140929 1)

Applicant: S AYOB 3)

ID NO. 6907015161086
Association: PHOENIX TAXI ASSOCIATION

Existing Licence Holder: NOT APPLICABLE 5)

ID NO. NOT APPLICABLE

Type of application: NEW OPERATING LICENCE

Vehicle Type: MINIBUS TAXI 9)

Region: GREATER NORTH 11)

Gazette Number: LGKZNG13-2022-JUN 2)

Applicant Address: 4) 118 B HENDRY ROAD OVERPORT DURBAN 4001

Existing Licence Holder Address: 6)

Operating Licence Number: 1364496 8)

10) 1 X 9-16 (SEATED) + 0 (STANDING)

KZPRERC2759398 - PHOENIX INNER CIRCLE ROUTE UNIT 1 - UNIT 13 12.1

NZPHERIOZ/39398 - PHOENIX INNER CIRCLE HOUT E UNIT 1 - UNIT 13
FROM PHOENIX TAXI RANK NO.86 INTO PANDORA ROAD, PICK UP PASSENGERS, LEFT TO LONGCROFT ROAD, PICK UP PASSENGERS, RIGHT TO PHOENIX HIGHWAY, PICK UP PASSENGERS, RIGHT TO LONG BURY, PICK UP PASSENGERS, CROSS PHOENIX HIGHWAY TO LENHAM DRIVE PICK UP PASSENGERS, LEFT TO FERNHAM DRIVE PICK UP PASSENGERS, LEFT TO HUNSLET DRIVE PICK UP PASSENGERS, LIGHT TO ABERDARE DRIVE PICK UP PASSENGERS RIGHT TO PHOENIX HIGHWAY, PICK UP PASSENGERS TO HILLHEAD DRIVE RIGHT TO WHITE HOUSE AND RETURN TO PHOENIX ON THE SAME ROUTE.

12.2

KZPRERC2759447 - INNER CIRCLE UNIT 1, 2, 3, 4, 7 AND 8
FROM PHOEMIX TAXI RANK NO.86, LEFT TO LONGCROFT PICK UP PASSENGERS, RIGHT TO PHOENIX HIGHWAY PICK UP PASSENGERS, RIGHT TO
RIDGECRORT DRIVE PICK UP PASSENGERS, RIGHT TO LONGBURRY DRIVE PICK UP PASSENGERS, LEFT TO CROFTBURY DRIVE PICK UP
PASSENGERS, LEFT TO EASTBURY DRIVE PICK UP PASSENGERS, RIGHT TO WHITE HOUSE SHOPPING CENTRE. FROM WHITE HOUSE SHOPPING
CENTRE INTO R103 LEFT INTO PHOENIX HIGHWAY, LEFT TO GREENBURY DRIVE, LEFT TO DALEVIEW DRIVE, LEFT TO STONEBRIDGE DRIVE, LEFT TO
RISEGATE DRIVE, LEFT TO STONEBRIDGE DRIVE AGAIN, RIGHT TO GREENBURY DRIVE, LEFT TO TOWER ROAD, LEFT TO CARDINAL ROAD, RIGHT TO
STONEBRIDGE DRIVE, LEFT TO ACARA STREET, LEFT TO STONEBRIDGE DRIVE, LEFT TO PHOENIX HIGHWAY, RIGHT TO PANDORA INTO PHOENIX
DI A7A TAYL DANK NORG

12.3

KZPRERC2759496 - INNER CIRCLE UNIT 1, 2, 3, 4, 5, 6, 7, 8, 9, 10, 11, 12 AND 13
FROM PHOENIX TAXI RANK NO. 86 TO PANDORA ROAD, RIGHT TO LONGCROFT PICK UP PASSENGERS, RIGHT TO LONGBURY DRIVE PICK UP
PASSENGERS, INTO LENHAM DRIVE PICK UP PASSENGERS, LEFT TO WHETSTONE DRIVE, PICK UP PASSENGERS, LEFT TO BROOKSTONE DRIVE PICK
UP PASSENGERS AND RETURN AT THE CLINIC, PICK UP PASSENGERS, LEFT TO FERNHAM DRIVE PICK UP PASSENGERS, LEFT TO PHOENIX
INDUTRIAL PARK PICK UP PASSENGERS RIGHT TO PHOENIX HIGHWAY PICK UP PASSENGERS LEFT TO CLAYFIELD DRIVE PICK UP PASSENGERS, LEFT
TO CRANBROOK DRIVE PICK UP PASSENGERS, RIGHT TO ROCKFORD DRIVE, LETT TO REDBURY DRIVE, LEFT TO RUSTON PLACE PICK UP
PASSENGERS, LEFT TO PHOENIX HIGHWAY PICK UP PASSENGERS, RIGHT TO RO3 INTO WHITE HOUSE AND RETURN ON THE SAME ROUTE.

12.4

KZPRERC2759545 - INNER CIRCLE UNTI 13, 14, 15 AND 16
FROM PHOENIX PLAZA TAXI RANK NO.86, RIGHT TO PANDORA STREET PICK UP PASSENGERS, RIGHT TO PHATHEON STREET PICK UP PASSENGERS, RIGHT TO J G CHAMPION DRIVE PICK UP PASSENGERS, RIGHT TO BRAISFORD AVENUE PICK UP PASSENGERS, INTO TATFORD AVENUE PICK UP PASSENGERS, LEFT TO RUFFORD AVENUE PICK UP PASSENGERS, LEFT TO RUFFORD AVENUE PICK UP PASSENGERS, LEFT TO NORTHCROFT AVENUE PICK UP PASSENGERS, LEFT TO SURFORD AVENUE PICK UP PASSENGERS RIGHT TO LENHAM DRIVE PICK UP PASSENGERS, LEFT TO NORTHCROFT AVENUE PICK UP PASSENGERS RIGHT TO NEDLEN UP PASSENGERS, LEFT TO NORTHCROFT AVENUE PICK UP PASSENGERS LEFT TO AVELEN CRESCENT PICK UP PASSENGERS RIGHT TO NEDLEN ROAD PICK UP PASSENGERS, LIGHT TO SELEEN CRESCENT PICK UP PASSENGERS, LEFT TO NORTHCROFT DRIVE PICK UP PASSENGERS, LEFT TO ESLEEN CRESCENT PICK UP PASSENGERS, LEFT TO ESLEEN CRESCENT PICK UP PASSENGERS, LIGHT TO LENHAM DRIVE PICK UP PASSENGERS, LEFT TO WESTHAM DRIVE, PICK UP PASSENGERS, LIGHT TO WESTHAM ROAD PICK UP PASSENGERS, LEFT TO IVERHAM ROAD PICK UP PASSENGERS ON TURN BACK AT KWAMAMBA STORES ON WESTHAM ROAD, PICK UP PASSENGERS LEFT TO HEXHAM ROAD, PICK UP PASSENGERS RIGH TO TO TOTTENHAM PLACE, PICK UP PASSENGERS RIGH TO TO TOTTENHAM PLACE, PICK UP PASSENGERS LEFT TO HEXHAM, LEFT TO TWICKENHAM PLACE PICK UP PASSENGERS LEFT TO LENHAM PICK UP PASSENGERS RIGHT TO JG CHAMPION DRIVE PICK UP PASSENGERS LEFT TO LENHAM PICK UP PASSENGERS RIGHT TO JG CHAMPION DRIVE PICK UP PASSENGERS LEFT TO PHOENIX HIGHTYO PHATHEON INTO PHOENIX PLAZA TAXI RANK NO86.

12.5

KZPRERC2759594 - PALM VIEW ROUTE INNER CIRCLE UNIT 20, 21, 23 AND 25
FROM PHOENIX PLAZA TAXI RANK NO.86 LEFT TO PERGUSUS ROAD PICK UP PASSENGERS, RIGHT TO PHOENIX HIGHWAY PICK UP PASSENGERS,
LEFT TO HANNAFORD DRIVE PICK UP PASSENGERS, RIGHT TO CANEHAVEN DRIVE PICK UP PASSENGERS, RIGHT TO JG CHAMPION DRIVE PICK UP
PASSENGERS, LEFT TO PALMVIEW DRIVE PICK UP PASSENGERS, RIGHT TO TRENANCE PARK DRIVE PICK UP PASSENGERS, LEFT TO CENTRAL PARK
DRIVE PICK UP PASSENGERS LEFT TO PALMVIEW DRIVE PICK UP PASSENGERS RIGHT TO JG CHAMPION DRIVE PICK UP PASSENGERS, LEFT TO
CANEHAVEN DRIVE PICK UP PASSENGERS, LEFT TO HANNAFORD DRIVE PICK UP PASSENGERS RIGHT TO PHOENIX HIGHWAY PICK UP PASSENGERS
LEFT TO LONGCROFT, RIGHT TO PANDORA ROAD TO PHOENIX TAXI RANK NO36 IN PHOENIX PLAZA.

12.6

KZPRERC2759643 - TERRANCE MANOR ROUTE UNTI 15, 19, 20, 23 AND 24
FROM PHOENIX PLAZA RAIN NO.86 PICK UP PASSENGERS, RIGHT TO PANDORA ROAD PICK UP PASSENGERS RIGHT TO PHARTHENON STREET PICK
UP PASSENGERS RIGHT TO CHARTFORD DRIVE PCICK UP PASSENGERS, RIGHT TO CHARTFORD DRIVE PICK UP PASSENGERS, LEFT TO SUNFORD
DRIVE PICK UP PASSENGERS, RIGHT TO ALLENFORD DRIVE PICK UP PASSENGERS, LEFT TO DIPSIDE ROAD PICK UP PASSENGERS, LEFT TO
ANNAFORD DRIVE PICK UP PASSENGERS, LEFT TO CANCHAVEN DRIVE PICK UP PASSENGERS, INTO BROOKDALE DRIVE PICK UP PASSENGERS,
LEFT TO CARDHAM DRIVE AND RETURN ON CARDHAM DRIVE TO JOIN CRESTBROOK DRIVE, LEFT TO PALMVIEW DRIVE PICK UP PASSENGERS,
TO TENANCE PARK DRIVE PICK UP PASSENGERS, RIGHT TO CRESTBROOK DRIVE PICK UP PASSENGERS, LEFT TO BROOKDALE DRIVE PICK UP PASSENGERS TO CANCHAVEN DRIVE
PICK UP PASSENGERS, RIGHT TO CRESTBROOK DRIVE PICK UP PASSENGERS, LEFT TO BROOKDALE DRIVE PICK UP PASSENGERS TO CANCHAVEN DRIVE
PICK UP PASSENGERS, RIGHT TO HANNAFORD DRIVE PICK UP PASSENGERS, RIGHT TO PHOENIX HIGHWAY, PICK UP PASSENGERS, LEFT TO
LONGCROFT, RIGHT TO PANDORA STREET TO PHOENIX TAXI RANK NO86 IN PHOENIX PLAZA.

12.7

KZPRERC2759692 - UNIT 17, 18, 19, 20, 21 AND 22
FROM PHOENIX TAXI RANK NO.86 IN PHOENIX PLAZA, PICK UP PASSENGERS, LEFT TO PARTHENON PICK UP PASSENGERS, RIGHT TO PHOENIX HIGHWAY PICK UP PASSENGERS, LEFT TO STANMORE DRIVE PICK UP PASSENGERS, LEFT TO GROVE END DRIVE PICK UP PASSENGERS, LEFT TO RUDMORE DRIVE PICK UP PASSENGERS, LEFT TO FORESTHAVEN DRIVE PICK UP PASSENGERS, RIGHT TO VIEWHAVEN DRIVE PICK UP PASSENGERS LEFT TO GANEHAVEN DRIVE PICK UP PASSENGERS, LEFT TO FOREST HAVEN DRIVE PICK UP PASSENGERS HAVEN DRIVE PICK UP PASSENGERS, LEFT TO FOREST HAVEN DRIVE PICK UP PASSENGERS, RIGHT TO HANNAFORD DRIVE PICK UP PASSENGERS, RIGHT TO PHOENIX HIGHWAY, PICK UP PASSENGERS, RIGHT TO LONGCROFT, RIGHT TO PANDORA ROAD TO PHOENIX TAXI PANKIN DEVORING PLASSENGERS. TAXI RANK IN PHOENIX PLAZA.



LGKZNG13-2022-JUN

REGION: ALL

12.8

KZPRERC2759741 - PHOENIX TO VERULAM
FROM PHOENIX PLAZA TAXI RANK NO36 TOPHOENIX HIGHWAY PCIK UP PASSENGER, TO RANK NO103 PICK UP PASSENGERS, RIGHT TO
WHITEHOUSE PICK UP POINT, PICK UP PASSENGERS CONTINUE TO MT EDGECOMBE PICK UP POINT PICK UP PASSENGERS CONTINUE ON R03, LEFT
TO M27 (JABU NGCOBO DRIVE) INTO IRELAND STREET VERULAM AND RETURN ON THE SAME ROUTE.

STREET TAXI RANK IN VERULAM.

RETURN ROUTE

FROM IRELAND STREET TAXI RANK IN VERULAM, INTO M27 (JABU NGCOBO) RIGHT TO OLD MAIN ROAD, RIGHT TO PHOENIX PLAZA TAXI RANK IN PHOENIX PLAZA.

12.9 KZPRERC2759790 - PHOENIX TO MT EDGECOMBE

KZPRERCZ/59/90 - PHOENIX TO MT EDECOMBE FROM PHOENIX TAXI RANK NO.86 IN PHOENIX PLAZA PICK UP PASSENGERS LEFT TO PANDORA STREET PICK UP PASSENGERS LEFT TO PARTHENON PICK UP PASSENGERS RIGHT TO PHOENIX HIGHWAY PICK UP PASSENGERS RIGHT TO RO2, LEFT TO SIPHOSETHU ROAD, LEFT TO FLANDERS DRIVE TO FLANDERS MALL IN MT. EDGECOMBE AND RETURN TO PHOENIX PLAZA TAXI RANK NO86 IN PHOENIX PLAZA ON THE SAME ROUTE.

KZPRERC2759839 - PHOENIX TO DURBAN 12.10

INZPHENIZ/198639 - PHUENIX TO DUHBAN
FROM PHOENIX TAXI RANK NO.86 IN PHOENIX PLAZA PICK UP PASSENGERS, LEFT TO PANDORA STREET PICK UP PASSENGERS, LEFT TO
PARTHENON PICK UP PASSENGERS, RIGHT TOPHOENIX HIGHWAY PICK UP PASSENGERS, RIGHT TO R0.2, LEFT TO SIPHOSETHU ROAD, LEFT TO
FLANDERS DRIVE, INTO M41, RIGHT INTO BRAMFISHER ROAD, LEFT TO SOLDIERS WAY LEFT TO DENNIS HURLEY STREET, LEFT TO INGCUCE STREET
LEFT TO A B XUMA STREET INTO RANK NO79 IN DURBAN.
RANK 39 IN DURBAN

FROM BRAMFISHER ROAD LEFT TO GREY STREET LEFT TO PRINCE EDWARD STREET TO RANK NO39 IN DURBAN AND RETURN TO PHOENIX.

RANK 57 IN DURBAN
FROM JULIUS NYERERE AVENUE RIGHT TO MARKET ROAD RIGHT TO JOHANNES NKOSI STREET TO RANK57 IN DURBAN AND RETURN TO PHOENIX. RANK 250 IN DURBAN FROM BRAMFISHER ROAD INTO DAVID WEBSTER STREET RIGHT TO JULIUS NYERERE AVENUE, RIGHT TO MARKET ROAD TAXI RANKNQ250 AND

RETURN TO PHOENIX



LGKZNG13-2022-JUN

REGION: ALL

Application Number: APP0141002 1)

Applicant: JM MYEZA 3) ID NO 5612125547080

Association: KWAMAKHUTHA UTD TAXI OWNERS ASSOCIATION

Existing Licence Holder: NOT APPLICABLE 5) ID NO. NOT APPLICABLE

- Type of application: NEW OPERATING LICENCE
- Vehicle Type: MINIBUS 9)
- Region: NINGIZMU 1 11)

Gazette Number: LGKZNG13-2022-JUN

Applicant Address: 4) 1362 KWA-MAKHUTHA P O AMANZIMTOTI KWA-ZULU NATAL 4126

Existing Licence Holder Address: 6)

- Operating Licence Number: LGKZN1103000468 8)
- 10) 1 X 15 (SEATED) + 0 (STANDING)

2206QQ2209WC00050300 - KWAMAKHUTHA TO ISIPINGQ 12.1

ZEDOZZESTWANIANIA TAXI RANK MTHAMBO ROAD PASSING KWAMAKHUTHA WASTE WATER TURN RIGHT TO SECTION, 10, 11 TURN LEFT TO KWAMAKHUTHA COMPREHENSIVE HIGH SCHOOL PASSING SIFISO SUPERMARKET TO KWAMAKHUTHA COMPREHENSIVE HIGH SCHOOL PASSING KWAMAKHUTHA SOPRTS GROUND PROCEED TO SECTION 19, 20, 21, 22, 23 PASSING GOSPEL CHURCH TURN RIGHT USING SOMPUKANE ROAD TO TIOXIDE, EZIMBOKODWENI PASSING KUSAKUSA PRIMARY SCHOOL, ZUZUMOHUELE HIGH SCHOOL, PASSING EKUHLENGI HOSPITAL, ORIENT PRIMARY SCHOOL LEFT INTO OLD MAIN ROAD, LEFT INTO PARDY ROAD AND PROCEED TO THE TAXI RANK IN PARDY ROAD, ISIPINGO, AND RETURN ALONG THE SAME ROUTE IN REVERSE.

2)

12.2 2209WC2206LS00148155 - FROM KWAMAKHUTHA TO DURBAN VIA ABOURTOWN.

FROM A REGISTERED TAXI RANK IN KWAMAKHUTHA TURN RIGHT INTO M 4N, PASS COASTAL COLLEGE ON THE LEFT, PASS KWAMAKHUTHA CLINICON THE RIGHT, PASS KWASHABALALA ON THE RIGHT, PASS KWAMAKHUTHA SERVICE STATION ON THE LEFT, TURN RIGHT INTO MASON ROADTURN LEFT TO JOIN M37 PASS SOUTHGATE INDUSTRIAL AREA, PROCEED TO CROSS THE FREEWAY OVER THE BRIDGE PASS MOSSKOLNIK ON RAMP, TURN LEFT TO JOIN KINGSWAY ROAD, (PROCEED TO PASS KINGSWAY HOSPITAL) TURN LEFT IN TO OPPENHEIMER ROAD AND PROCEED STRAIGHT INTO THE TAXI RANK IN ABOURTOWN, FROM ABOURTOWN MALL TURN LEFT INTO ABOUR ROAD, TURN RIGHT INTO DICKENS ROAD, TURN LEFT INTO MEREWAYNORTH BOUND, PROCEED AND TURN LEFT INTO JACOBS OFF RAMP (DROP ONLY) BACK TO FREEWAY, TURN LEFT INTO MOORE ROAD, RIGHT INTO WARWICK AVENUE, RIGHT INTO ALICE STREET, RIGHT INTO GREY STREET, RIGHT INTO BOUND STREET, RIGHT INTO STREET

12.3 2209WC2209WC00148158 - FROM KWAMAKHLITHA TO ISIPINGO VIA ARROLIRTOWN

FROM AN APPROVED TAXI RANK IN KWAMAKHUTHA TURN RIGHT INTO M4N PASS COASTAL COLLEGE ON THE LEFT PASS KWAMAKHUTHA CLINIC ON THE RIGHT, PASS KWASHABALALA, TURN LEFT INTO SOMPUKANE ROAD, PASS KWAMAKHUTHA SERVICE STATION ON THE RIGHT, TURN RIGHT NEXT TO THE FULL GOSPEL CHURCH (KWAMAKHUTHA CEMETERY ON THE RIGHT), PROCEED STRAIGHT TILL PASSING ZUZUMOHELE HIGH SCHOOL ON THE LEFT JOIN M37, TURN RIGHT INTO PARKS BRIDGE INTO KYNOCHROAD, PASS SIYADUMA DEPOT ON THE RIGHT, TURN LEFT INTO DICKEN ROAD, TURN RIGHT INTO OPPENHEIMER, PASS EZIMBOKODWENI RAILWAY STATION, TURN RIGHT INTO ARBOUR ROAD, AND PROCEED TO TAXI RANK IN ARBOUR TOWN. FROM ARBOUR TOWN TAXI RANK CROSS ARBOUR ROAD TO JOIN OPPENHEIMER ROAD, PASS CHICKEN LICKEN ON THE RIGHT, PASS SHELL GARAGE (GRANTS), ON THE LEFT, CROSS OVER THE FREEWAY, TURN LEFT INTO KINGS WAY ROAD, PROCEED TO PROSPECTOON ROAD, PASS DEPT OF HOME AFFAIRS ON THE LEFT, PASS TRADE CENTRE ON THE LEFT, TURN INTO ISIPINGO OLD MAIN ROAD, TURN RIGHT TO PARDY ROAD INTO KWAMAKHUTHA TAXI RANK NO610, AND RETURN USING THE SAME ROUTE. NO PICKING UP OF PASSENGERS BETWEEN PROSPECTON ROAD AND PARDY ROAD ON THE ROUTE TO ISIPINGO APPROVED.

12.4 2209WC2209WC00148159 - ARBOURTOWN TO KWAMAKHUTHA

FROM APPROVED TAXI IN ARBOURTOWN TURN RIGHT INTO M87, PASSING AUNDE FACTORY PROCEED STRAIGHT, PASS WOODHOUSE USING M87 PROCEED STRAIGHT AND TURN TO P14, THEN RIGHT INTO M37 KWAMAKHUTHA, TURN LEFT TO MAIN ROAD AND PROCEED TO KWA MAKHUTHA TAXI RANK DIRECT AND RETURN USING THE SAME APPROVED ROUTE.

12.5 2209WC2206ME00148160 - KWAMAKHUTHA TO ATHLONE PARK VIA ARBOURTOWN.

FROM A REGISTERED TAXI RANK IN KWAMAKHUTHA TURN LEFT INTO M4S, TURN LEFT INTO M3TE, PROCEED STRAIGHT PASS WOODHOUSE GARAGE, PASS THE SOUTH GATE INDUSTRIAL AREA ON THE RIGHT HAND SIDE, TURN LEFT TO CROSS OVER THE FREEWAY AND TURN LEFT INTO KINGSWAY ROAD, PASSKINGSWAY HOSPITAL ON THE LEFT. TURN LEFT INTO KING ROAD TURN LEFT INTO WARNER ROAD, TO ATHLONE PARK CENTRE IN RANK 66, TURN LEFT INTO LINXOUT ROAD, TURN RIGHT INTO DICKING ROAD, CROSS OVER THE FREEWAY, TURN RIGHT INTO ABOUR ROAD AND PROCEED TO TAXI RANK IN ARBOUTOWN, TURN TO KWAMAKHUTHA USING THE SAME ROUTEAPPROVEDCONDITIONS:THE APPLICANTS ARE ALLOWED TO RANK/PARK VEHICLES ACCORDING TO THE NUMBER OF BAYS ALLOCATED BY ARBOURTOWN MALL.

12.6 2206QO2209WC00050301 - MAKHUTHA TO ISIPINGO

FROM WADE ROAD EZIMANGWENI TURN RIGHT TO ADAMS ROAD STRAIGHT TO WOODHOUSE SUPERMARKET THEN TURN RIGHT MS5, PASSING (WAMAKHUTHA CEMETERY, KWAMBONWA, TIOXIDE, EKHLENGENI HOSPITAL, ORIENT PRIMARY SCHOOL IN LOTUS PARK STRAIGHT TO ISIPINGO PARDY ROAD TAXI RANK DIRECT AND RETURN.

12.7

2206QO2209WC00050303 - KWAMAKHUTHA TO ISIPINGO
FROM KWAMAKHUTHA TAXI RANK, MTHAMBO ROAD TO KWASHABALALA USING OLD MAIN ROAD (MS5), TURN TO AMANZIMTOTI ROAD TURN LEFT TO
M37 PROCEED TO MOSS KOLNICK ROAD TURN LEFT TO LAVENDER GATE DRIVE TO INDUSTRIAL PARK AUNDE FACTORY AND RETURN ALONG THE SAME ROUTE IN REVERSE

3)

11)



GAZETTE

LGKZNG13-2022-JUN

REGION: ALL

Application Number: APP0141004 1)

Applicant: SM MTHETHWA ID NO. 9305315298087

Association: MAPHEPHETHE TAXI ASSOCIATION

Existing Licence Holder: TSHELENKOSI AARON GWALA 5)

ID NO. 6204095857084

Gazette Number: LGKZNG13-2022-JUN 2)

Applicant Address: 4) 21 YOUNGHEWY QUEENSBURGH 4093

Existing Licence Holder Address: P.O. BOX2518 6)

INANDA, DURBAN KWAZULU-NATAI KWA-ZULU NATAL 4310

7) Type of application: RENEWAL AND NORMAL TRANSFER AND COV

Vehicle Type: MINIBUS

Region: GREATER NORTH

Operating Licence Number: LGKZN1403001367

10) 1 X 15 (SEATED) + 0 (STANDING)

2206LS2206LS00053624 - MAPHEPHETHENI TO DURBAN. 12.1

FROM APPROVED TAXI RANK IN MAPHEPHETHENI (MBEJE STORE)ON D1504 LEFT INTO P718, RIGHT TURN INTO P100, RIGHT TURN INTO M27/P93, LEFT TURN INTO MR93/M25(KWAMASHU HIGHWAY), INTO NORTH COAST ROAD, INTO UMGENI ROAD, INTO SOLDIER WAY TAXI RANK.

8)

UMGENI ROAD, RIGHT INTO LEOPOLD STREET, RIGHT INTO WARWICK AVENUE, RIGHT INTO ALICE STREET, RIGHT INTO SOLDIERS WAY ROAD AND PROCEED INTO SOLDIERS WAY TAXI RANK.

ALTERNATIVELY.

FROM KWAMASHU HIGHWAY (M25), TURN RIGHT INTO N2, LEFT INTO N3 EAST BOUND, LEFT INTO OLD DUTCH ROAD, INTO ALICE STREET RIGHT INTO SOLDIERS WAY TAXI RANK.

12.2 2206OM2206LS00055478 - OPHISWENLTO DURBAN

> FROM APPROVED TAXI RANK IN OPHISWENI ON UMYEKA ROAD (A3802)LEFT INTO D1504 LEFT INTO P718 RIGHT INTO P100 RIGHT INTO M27/P93 LEFT INTO MR93/M25 (KWAMASHU HIGHWAY),INTO NORTH COAST ROAD INTO UMGENI ROAD RIGHT INTO LEOPOLD STREET RIGHT INTO WARWICK AVENUE RIGHT INTO ALICE STREET RIGHT INTO SOLDIERS WAY ROAD AND PROCEED INTO SOLDIERS WAY TAXI BANK

ATERNATIVELY FROM KWAMASHU HIGHWAY (M25) TURN RIGHTINTO N2,LEFT INTO N3 EAST BOUND LEFT INTO OLD DUTCH ROAD INTO ALICE STREET RIGHT INTO SOLDIERS WAY ROAD AND PROCEED INTO SOLDIERS WAY TAXI RANK.

12.3 2206PM2206LS00055480 - VUTHA TO DURBAN.

FROM APPROVED TAXI RANK IN KWAVUTHA STORE ALONG VUTHA ROAD (&796) LEFT TURN INTO P718 RIGHT INTO P100 LEFT INTO MR93/M25(KWAMASHU HIGHWAY)INTO NORTH COAST ROAD INTO UMGENI ROAD RIGHT INTO LEOPOLD STREET RIGHT INTO WARWICK AVENUE RIGHT INTO ALICE STREET RIGHT INTO SOLDIERS WAY ROAD AND PROCEED INTO SOLDIERS WAY TAXI RANK.

ALTERNATIVELY: FROM KWAMASHU HIGHWAY (N25) TURN RIGHT INTO N2 LEFT INTO N3 EAST BOUND INTO OLD DUTCH ROAD INTO ALICE STREET RIGHT INTO SOLDIERS WAY ROAD AND PROCEED INTO SOLDIERS WAY TAXI RANK.

12.4 2206OM2206LS00055481 - 4.ODADENI TO DURBAN

FROM APPROVED TAXI RANK IN ODADENI ROAD (A3798)RIGHT INTO P718 RIGHT INTO P100 RIGHT INTO M27/P23,LEFT INTO MR93/M25(KWAMASHU HIGHWAY) INTO NORTH COAST ROAD INTO UMGENI ROAD RIGHT INTO LEOPOLD STREET RIGHT INTO WARWICK AVENUE RIGHT INTO ALICE STREET RIGHT INTO SOLDIERS WAY ROAD AND PROCEED IN SOLDIERS TAXI RANK.

ALTERNATIVELY: FROM KWAMASHU HIGHWAY (N25) TURN RIGHT INTO N2 LEFT INTO N3 EAST BOUND LEFT INTO OLD DUTCH INTO ALICE STREET RIGHT INTO SOLDIERS WAY ROAD AND PROCEED INTO SOLDIERS WAY TAXI RANK.

12.5 2206OM2206RK00055482 - 5.MAPHEPHETHENI TO PINETOWN

FROM APPROVEDTAXI RANK IN MAPHEPHETHENI (MBEJE STORE) ON D1504,RIGHT INTO P718,RIGHT TURN INTO (P259)INTO FISCHER ROAD,RIGHT INTO M33/INANDA ROAD,LEFT INTO OLD MAIN ROAD IN HILLCREST (DROP-OFF AND PICK -UP) LEFT INTO M3,LEFT INTO OLD MAIN ROAD,RIGHT INTO ANDERSON ROAD AND PROCEED INTO ANDERSON ROAD TAXI RANK.

12.6 22060M22060A00055483 - 6, MAPHEPHETHENI TO INANDA.

FROM APPROVED TAXI RANK IN INANDA TAXI RANK (EMTSHEBHENI) INTO №7/P93,LEFT INTO P100 LEFT INTO P718 RIGHT INTO D1504 AND PROCEED INTO MAPHEPHETHENI TAXI RANK (MBEJE STORE).



LGKZNG13-2022-JUN **REGION: ALL**

 Application Number: APP0141 	1065
---	------

Applicant: ☐ LIFE TIME TOURS (PTY) LTD ID NO. 2019/174700/07
Association: NOT AVAILABLE 3)

Existing Licence Holder: NOT APPLICABLE **ID NO.** NOT APPLICABLE 5)

Type of application: NEW OPERATING LICENCE

11) Region: KING CETSHWAYO

Vehicle Type: OTHER 9)

2) Gazette Number: LGKZNG13-2022-JUN

Applicant Address: 4) P O BOX 1046 ESIKHAWINI 3887

Existing Licence Holder Address: NOT APPLICABLE 6)

Operating Licence Number: NOTAVAILABLE

1 X 0 (SEATED) 10)

KZPRERC2813298 - FROM 22 CERAMIC CURVE ALTON RICHARDS BAY TO VARIOUS DESTINATION POINTS WITHIN THE PROVINCE OF KWAZULU NATAL AND RETURN.

8)



GAZETTE LGKZNG13-2022-JUN

REGION: ALL

1) A	pplication	Number:	APP0141066

Applicant: ☐ LIFE TIME TOURS (PTY) LTD ID NO. 2019/174700/07
Association: NOT AVAILABLE 3)

Existing Licence Holder: NOT APPLICABLE **ID NO.** NOT APPLICABLE 5)

Type of application: NEW OPERATING LICENCE

Vehicle Type: OTHER

11) Region: KING CETSHWAYO

2) Gazette Number: LGKZNG13-2022-JUN

Applicant Address: 4) P O BOX 1046 ESIKHAWINI 3887

Existing Licence Holder Address: NOT APPLICABLE 6)

Operating Licence Number: NOTAVAILABLE 8)

1 X 0 (SEATED) 10)

KZPRERC2813298 - FROM 22 CERAMIC CURVE ALTON RICHARDS BAY TO VARIOUS DESTINATION POINTS WITHIN THE PROVINCE OF KWAZULU NATAL AND RETURN.



LGKZNG13-2022-JUN **REGION: ALL**

1)	Application	Number:	APP0141067
----	-------------	---------	------------

Applicant: ☐ LIFE TIME TOURS (PTY) LTD ID NO. 2019/174700/07
Association: NOT AVAILABLE 3)

Existing Licence Holder: NOT APPLICABLE **ID NO.** NOT APPLICABLE 5)

Type of application: NEW OPERATING LICENCE

Vehicle Type: OTHER

11) Region: KING CETSHWAYO

2) Gazette Number: LGKZNG13-2022-JUN

Applicant Address: 4) P O BOX 1046 ESIKHAWINI 3887

Existing Licence Holder Address: NOT APPLICABLE 6)

Operating Licence Number: NOTAVAILABLE

1 X 0 (SEATED) 10)

KZPRERC2813298 - FROM 22 CERAMIC CURVE ALTON RICHARDS BAY TO VARIOUS DESTINATION POINTS WITHIN THE PROVINCE OF KWAZULU NATAL AND RETURN.

8)



LGKZNG13-2022-JUN

REGION: ALL

1) Application Number: APP0141070

Applicant: LC NSELE ID NO. 7005210387082 Association: NOT AVAILABLE 3)

Existing Licence Holder: NOT APPLICABLE 5)

ID NO. NOT APPLICABLE

Type of application: NEW OPERATING LICENCE

Vehicle Type: OTHER 9)

11) Region: ETHEKWENI AND ILEMBE

Gazette Number: LGKZNG13-2022-JUN 2)

Applicant Address: 4) LOT 3730 44 STRAWBERY STREET WATERLOO 4319

Existing Licence Holder Address: 6)

Operating Licence Number: NOTAVAILABLE 8)

10) 1 X 0 (SEATED)

12.1

KZPRERC2872343 - SCHOLARS AND THEIR PERSONAL EFFECTS:
NO.44 STRAWBERRY STREET TO DIANTHUS PRIMARY SCHOOL
THE VEHICLE STARTS AT HOME HOUSE NO44 STRAWBERRY STREET THEN TURN RIGHT TO JOIN42 ORANGE DRIVE AND PICK UP 2 LEARNERS THEN
PROCEED STRAIGHT THEN TURN LEFT TO PLAM STREET TO PICK UP 4 LEARNERS AT HOUSE NO3689 AND THEN PROCEED STRAIGHT TO PICK UP 2
LEARNERS AT HOUSE NO3816 THEN TURN LEFT TO PICKLE PEAR ROAD TO PICK UP 3 LEARNERS AT HOUSE NO7881 AND THEN TURN RIGHT TO LILI
ROAD TO PICK UP 4 LEARNERS AT HOUSE NO56464 THEN RIGHT TO CROCODILE ROAD THEN PROCEED STRAIGHT THEN TURN LEFT TO JOIN MAIN
ROAD IRELAND STREET THEN TURN LEFT AND PASS TODD STREET THEN JOIN RUSSOM STREET TO DROP OFF ALL LEARNERS AT DIANTHUS
PRIMARY SCHOOL.
I THEN GO BACK HOME AND WAIT FOR SCHOOL DEPARTURE. I USE THE SAME ROUTE IN THE AFTERNOON TO PICK UP AND DROP OFF ALL LEARNERS.

AT THEIR HOMES.



LGKZNG13-2022-JUN

REGION: ALL

1) Application Number: APP0141081

Applicant: LC NSELE ID NO. 7005210387082 Association: NOT AVAILABLE 3)

Existing Licence Holder: NOT APPLICABLE 5)

ID NO. NOT APPLICABLE

Type of application: NEW OPERATING LICENCE

Vehicle Type: OTHER 9)

11) Region: ETHEKWENI AND ILEMBE

2) Gazette Number: LGKZNG13-2022-JUN

Applicant Address: 4) LOT 3730 44 STRAWBERY STREET WATERLOO 4319

Existing Licence Holder Address: 6)

Operating Licence Number: NOTAVAILABLE 8)

10) 1 X 0 (SEATED)

12.1

KZPRERC2872294 - SCHOLARS AND THEIR PERSONAL EFFECTS:
NO.44 STRAWBERRY STREET TO LOTUSVILLE PRIMARY SCHOOL
THE VEHICLE START AT HOUSE NO44 STRAWBERRY STREET WITH 2 LEARNERS THEN TURN LEFT TO JOIN MULBERRY ROAD AND PICK UP3
LEARNERS AT HOUSE NO3444 THEN PROCEED STRAIGHT AND TURN RIGHT TO JOIN GRAPE STREET PICK UP4 LEARNERS AT HOUSE NO.60 THEN
PROCEED STRAIGHT THEN TURN RIGHT TO LILI ROAD AND PICK UP3 LEARNERS AT HOUSE NO.4037 THEN TURN RIGHT TO JOIN CROCODILE ROAD
THEN TURN LEFT TO JOIN JABU NGCOBO STREET THEN TURN RIGHT TO JOIN PRIMAPOSE AVENUE PROCEED THEN TURN RIGHT TO JOINS8
TREVANNEN ROAD AND DROP OFF ALL LEARNERS AT LOTUSVILLE PRIMARY SCHOOL.
I THEN GO BACK HOME AND PARK THE VEHICLE WAIT FOR SCHOOL DEPARTURE. I USE THE SAME ROUTE TO DROP OF ALL LEARNERS AT THEIR
HOMES.

3)



GAZETTE

LGKZNG13-2022-JUN

REGION: ALL

Application Number: APP0141092 1)

Applicant: SG SIBISI ID NO. 8312135776087 Association: NOT AVAILABLE

Existing Licence Holder: NOT APPLICABLE ID NO. NOT APPLICABLE 5)

Type of application: NEW OPERATING LICENCE 7)

Vehicle Type: OTHER

11) Region: ETHEKWENI AND ILEMBE

Gazette Number: LGKZNG13-2022-JUN 2)

Applicant Address: 4) 40538 HLUHLUWE VILLAGE IMFUME 4125

Existing Licence Holder Address: NOT APPLICABLE 6)

Operating Licence Number: NOTAVAILABLE 8)

1 X 0 (SEATED) 10)

REGION: ETHEKWENI AND ILEMBE

IXZPERC2872098 - SCHOLARS AND THEIR PERSONAL EFFECTS:
NO.40538 HLUHLUWE VILLAGE TO KINGSBURG PRIMARY SCHOOL
THE VEHICLE STARTS AT HOME HOUSE NO.40538 HLUHLUWE VILLAGE WITH 2 LEARNERS TURN RIGHT TO JOIN UNNAMED ROAD PROCEED TO
HOUSE NO.46541 HLUHLUWE VILLAGE AND PICK UP 4 LEARNERS PROCEED STRAIGHT AT T-JUNCTION TURN RIGHT TO JOIN SOBONAKHONA ROAD PROCEED AT HOUSE
NO.70101 PICK UP 4 LEARNERS PROCEED STRAIGHT AT T-JUNCTION TURN LEFT TO JOIN SOBONAKHONA ROAD PROCEED AT HOUSE
NO.70101 PICK UP 4 LEARNERS PROCEED STRAIGHT AT T-JUNCTION TURN RIGHT TO JOIN SIDIYA HIGHWAY PROCEED AT T-JUNCTION TURN LEFT TO
JOIN UMHLAMBAMASI ROAD PROCEED AT HOUSE NO.31579 PICK UP 2 LEARNERS MAKE A U-TURN AT T-JUNCTION TURN LEFT TO RE-JOIN SIDIYA
HIGHWAY PROCEED PASS MAGABENI COMMUNITY HALL PROCEED STRAIGHT AND REACH SHESHISA PRIMARY SCHOOL AND DROP OFFS LEARNERS
PROCEED WITH SIDIYA HIGHWAY AT CROSS ROADS TURN RIGHT STILL ON SIDIYA HIGHWAY PROCEED STRAIGHT AT T-JUNCTION TURN RIGHT TO JO
P197-3 PROCEED PASS MKOMAS DRIFT PRIMARY SCHOOL PROCEED STRAIGHT AT THE ROBOTS TURN RIGHT STILLON 197-3 PROCEED INSTITUTION TURN LEFT TO JOIN PROCEED PASS SACARS REPROSEED STRAIGHT AT TO JOIN PROCEED STRAIGHT AT THE ROBOTS
TURN LEFT TO JOIN SUB MKHIZE DRIVE PASS ENGEN GARAGE PROCEED STRAIGHT AT THE ROBOTS
TURN LEFT TO JOIN SUB MKHIZE DRIVE PASS ENGEN GARAGE PROCEED STRAIGHT AT T-JUNCTION TURN LEFT TO JOIN TURN LEFT TO JOIN STREET PROCEED
THEN TURN RIGHT TO JOIN 10451 STREET PROCEED AT T-JUNCTION TURN LEFT TO JOIN TURN LEFT TO DISSONO9 STREET PROCEED
THEN TURN RIGHT TO JOIN 10451 STREET PROCEED AT T-JUNCTION TURN LEFT TO JOIN TURN LEFT TO DROPO THEM OFF THEIR HOMES.

THEN RETURN HOME AND PARK THE VEHLCLE AND WAIT FOR SCHOOL DEPARTURES. I USE THE SAME ROUTE TO DROP THEM OFF THEIR HOMES.



LGKZNG13-2022-JUN

REGION: ALL

- 1) Application Number: APP0141111
- Applicant: SJ MKHIZE 3) ID NO. 7704025577081 Association: NOT AVAILABLE
- Existing Licence Holder: NOT APPLICABLE 5) **ID NO.** NOT APPLICABLE
- Type of application: NEW OPERATING LICENCE 7)
- 9) Vehicle Type: OTHER
- Region: ETHEKWENI AND ILEMBE 11)

- Gazette Number: LGKZNG13-2022-JUN
- Applicant Address: 4) 346 UMKOMAAS 4170
- **Existing Licence Holder Address:** NOT APPLICABLE 6)
- Operating Licence Number: NOTAVAILABLE 8)
- 10) 1 X 0 (SEATED)

KZPRERC2872049 - SCHOLARS AND THEIR PERSONAL EFFECTS

KZPRERC2872049 - SCHOLARS AND THEIR PERSONAL EFFECTS:
NO.1266 UMHLAMBAMASI ROAD TO ISIPINGO PRIMARY SCHOOL
THE VEHICLE STARTS FROM HOME AT HOUSE NO.1269 UMHLAMBAMASI ROAD AND TURN LEFT TO JOIN UMHLAMBAMASI ROAD THEN TURN RIGHT TO
JOIN SENZENI ROAD TO PICK UP 2 LEARNERS AT HOUSE NO.1273 THEN PROCEED AND TURN LEFT TO JOIN UMSIKAZI ROAD AND PROCEED
STRAIGHT TO JOIN NYONIKAYIPHUMULI ROAD TO PICK UP 4 LEARNERS AT HOUSE NO.1284 THEN PROCEED STRAIGHT WITH NYONIKAYIPHUMULI
ROAD CROSSING LUNGUZA ROAD TO PICK UP 3 LEARNERS AT HOUSE NO.1284 THEN PROCEED STRAIGHT WITH NYONIKAYIPHUMULI
ROAD CROSSING LUNGUZA ROAD TO PICK UP 3 LEARNERS AT HOUSE NO.1284 THEN PROCEED STRAIGHT WITH NYONIKAYIPHUMULI
THEN TURN LEFT TO JOIN SIDIYA HIGHWAY THEN PROCEED STRAIGHT TO PICK UP 4 LEARNERS AT HOUSE NO.1314 THEN PROCEED STRAIGHT AND
TURN LEFT TO JOIN SIBHAXADA ROAD THEN PROCEED STRAIGHT PASS MFUNDO CAR WASH TO PICK UP 4 LEARNERS AT HOUSE NO.1327 THEN
PROCEED STRAIGHT PASS UMGABABA PRIMARY SCHOOL AND TURN LEFT TO ACCESS ROAD HEADING TO R02 THEN PICK UP 4 LEARNERS AT
HOUSE NO.1344 PROCEED WITH ACCESS ROAD TO R102 THEN TURNING LEFT TO JOIN ROAD R102 THEN PROCEED STRAIGHT WITH R102 AND TURN
LEFT TO JOIN THE ACCESS ROAD THEN PROCEED TO IN NY THEN PROCEED STRAIGHT WITH THE NY PASS AMANZIMTOTI BEACH, PROCEED AND
TURN LEFT TO JOIN JEFFELS ROAD THEN TURN LEFT TO JOIN WILLCOX ROAD, PROCEED STRAIGHT WITH THE NY PASS AMANZIMTOTI BEACH, PROCEED AND
THEN TURN RIGHT TO SAUNDERS AVENUE AND TURN RIGHT TO WASTON ROAD THEN PROCEED STRAIGHT AND TURN LEFT TO JOIN PHILA NDWANDWE ROAD
THEN TURN RIGHT TO SAUNDERS AVENUE AND TURN RIGHT TO WASTON ROAD THEN PROCEED STRAIGHT AND TURN LEFT TO JOIN LOTUS ROAD
THEN GO BACK TO PARK AND WAIT FOR SCHOOL DEPARTURE. USE THE SAME ROUTE IN THE AFTERNOON WHEN PICKING THEM UP FROM SCHOOL
TO DROP THEM OFF AT THEIR HOMES.

2)



LGKZNG13-2022-JUN

REGION: ALL

1) Application Number: APP0141119

Applicant: SJ MKHIZE ID NO. 7704025577081 Association: NOT AVAILABLE 3)

Existing Licence Holder: NOT APPLICABLE ID NO. NOT APPLICABLE 5)

Type of application: NEW OPERATING LICENCE 7)

9) Vehicle Type: OTHER

Region: ETHEKWENI AND ILEMBE 11)

Gazette Number: LGKZNG13-2022-JUN 2)

Applicant Address: 4) 346 UMKOMAAS 4170

Existing Licence Holder Address: NOT APPLICABLE 6)

Operating Licence Number: NOTAVAILABLE 8)

10) 1 X 0 (SEATED)

KZPRERC2872000 - SCHOLARS AND THEIR PERSONAL EFFECTS:

IZZPERG2872000 - SCHOLARS AND THEIR PERSONAL EFFECTS:

NO.1266 UMHLAMBAMASI ROAD TO DURBAN SOUTH PRIMARY SCHOOL
THE VEHICLE START FROM HOME HOUSE NO.1266 UMHLAMBAMASI ROAD AND TURN RIGHT TO UMHLAMBAMASI ROAD TO PICK UP2 LEARNERS AT
HOUSE NO.1267 PROCEED AND TURN LEFT TO JOIN UMSAKAZI ROAD TO PICK UP4 LEARNERS AT HOUSE NO.1271 THEN PROCEED STRAIGHT AND
PICK 2 LEARNERS AT HOUSE NO.1264 PROCEED STRAIGHT AND TURN LEFT TO JOIN NYONIKAYIPHUMULI TO PICK UP3 LEARNERS AT HOUSE NO.1258
THEN PROCEED STRAIGHT TO PICK UP3 LEARNERS AT HOUSE NO.1247 THEN PROCEED STRAIGHT AND TURN RIGHT TO JOIN SIDIYA HIGHWAY THEN
PROCEED STRAIGHT PASS MARRY TARREN AND JOIN OAK STREET THEN PROCEED STRAIGHT PASS DLAMBULA PRIMARY SCHOOL AND TURN LEFT
TO JOIN NZ THEN PROCEED STRAIGHT WITH NZ PASS SALAJEES HOME GOOD STORE THEN PROCEED STRAIGHT AND JOIN MY THEN PROCEED
STRAIGHT AND TURN RIGHT TO JOIN RICHBOROUGH ROAD THEN TURN LEFT TO JACOB ROAD AND TURN RIGHT TO JOIN BLAMEY ROAD THEN
PROCEED AND TURN LEFT AND REACH DURBAN SOUTH PRIMARY SCHOOL.
THEN GO BACK TO PARK AND WAIT FOR SCHOOL DEPARTURE. USE THE SAME ROUTE IN THE AFTERNOON WHEN PICKING THEM UP FROM SCHOOL

THEN GO BACK TO PARK AND WAIT FOR SCHOOL DEPARTURE. USE THE SAME ROUTE IN THE AFTERNOON WHEN PICKING THEM UP FROM SCHOOL TO DROP OFF THEM TO THEIR HOMES.



LGKZNG13-2022-JUN

REGION: ALL

1) Application Number: APP0141122

Applicant: SJ MKHIZE 3) ID NO. 7704025577081 Association: NOT AVAILABLE

Existing Licence Holder: NOT APPLICABLE 5)

ID NO. NOT APPLICABLE

Type of application: NEW OPERATING LICENCE 7)

9) Vehicle Type: OTHER

Region: ETHEKWENI AND ILEMBE 11)

Gazette Number: LGKZNG13-2022-JUN 2)

Applicant Address: 4) 346 UMKOMAAS 4170

Existing Licence Holder Address: NOT APPLICABLE 6)

Operating Licence Number: NOTAVAILABLE 8)

10) 1 X 0 (SEATED)

KZPRERC2871951 - SCHOLARS AND THEIR PERSONAL EFFECTS:

KZPRERC2871951 - SCHOLARS AND THEIR PERSONAL EFFECTS:

NO.1266 UMHLAMBAMASI ROAD TO DURBAN EAST PRIMARY SCHOOL

THE VEHICLE STARTS FROM HOME AT HOUSE NO.1266 UMHLAMBAMASI ROAD WITH 4 LEARNERS AND TURN RIGHT AT UMHLARNBAMASI ROAD, THEN PROCEED STRAIGHT TO PICK UP 3 LEARNERS AT HOUSE NO.1271 AND TURN LEFT TO JOIN UMSIKAZI ROAD TO PICK UP 4 LEARNERS AT HOUSE NO.1307 THEN PROCEED STRAIGHT TO PICK UP 3 LEARNERS AT HOUSE NO.1307 THEN PROCEED STRAIGHT TO PICK UP 3 LEARNERS AT HOUSE NO.1307 THEN PROCEED STRAIGHT TO JOIN NO.1307 THEN PROCEED STRAIGHT AND TURN LEFT TO JOIN NO.1289 THEN PROCEED STRAIGHT PASS MILE TUCK-SHOP AND TURN RIGHT TO JOIN SIDIYA HIGHWAY PROCEED STRAIGHT CROSS SIBHAKADA ROAD AND JOIN OAK STREET THEN PROCEED STRAIGHT PASS DLAMUKA PRIMARY SCHOOL AND PROCEED STRAIGHT THEN TURN LEFT TO JOIN NO.101 NO.101 PASS MILE TUCK-SHOP AND JOIN OAK STREET THEN PROCEED STRAIGHT AND JOIN DEAD PROCEED STRAIGHT PASS UMGABABA LOUNGE AND PROCEED STRAIGHT WITH NO.101 NO.1

TO DROP OFF THEM TO THEIR HOMES.

5)

11)



GAZETTE

LGKZNG13-2022-JUN

REGION: ALL

Application Number: APP0141133 1)

Applicant: SE MLAMBO 3) ID NO 7406285903086

Association: UMZUMBE TAXI OWNERS ASSOCIATION

Gazette Number: LGKZNG13-2022-JUN 2)

Applicant Address: 4) O BOX 31982 UMZUMBE

4226

Existing Licence Holder Address: NOT APPLICABLE 6)

7) Type of application: NEW OPERATING LICENCE

Existing Licence Holder: NOT APPLICABLE

Vehicle Type: MINIBUS 9) Region: UGU-OGWINI

8) Operating Licence Number: NOTAVAILABLE

10) 1 X 15 (SEATED) + 0 (STANDING)

22063U22063V00165427 - UMZUMBE TO HIBBERDENE

EXIT 2 TO HIBBERDENE

ID NO. NOT APPLICABLE

EATLY TO HIDDRIVEN.

FROM UMZUMBE TAXI RANK TO ALL VILLAGES WITHIN UMZUMBE, NAMES OF THE VILLAGES: KWAHLONGWA FAIRVIEW,
MORRISION,MSWILLI,PEAK,STORE,ODEKE,MAGOG,GWABE,MAHLAHLANE,KWAMDAKA,TRIBIAL COURT,COMMUNITY HALL,KWAMADLALA, PICK AND
DROP PASSENGERS AND EXIST TO DIFFERENT DESTINATION.PROCEED WITH DISO PASSING FAIRVIEW MISSION, TURN LEFT JOINING M4 TO DURBAN
PROCEED STRAIGHT INTO BROOK STREET RANK NO 90. OFFLOAD AND LOAD PASSENGERS AND RETURN TO UMZUMBE RANK IN REVERSE OERDER.

12.2 22063U22066V10165435 - UMZUMBE TO UMZINTO

EXIT 4 TO UMZINTO
FROM UMZUMBE TAXI RANK TO ALL VILLAGES WITHIN UMZUMBE, NAMES OF THE VILLAGES: KWAHLONGWA FAIRVIEW, MORRISION,
MSWILLI, PEAK, STORE, ODEKE, MAGOG, GWABE, MAHLAHLANE, KWAAMDAKA, TRIBIAL COURT, COMMUNITY HALL, KWAMADLALA, PICK AND DROP
PASSENGERS AND EXIST TO DIFFERENT DESTINATION, PROCEED WITHIN DISO PASSING FAIRVIEW MISSION TURN LEFT JOINING RIO? PROCEED
STRAIGHT WITH RIO? TURN RIGHT JOINING FREEWAY Nº NORTH, TURN LEFT UMZINTO NORTH R612, TURN LEFT INTO R612. UMZINTO NORTH PROCEED
WITH R612, RIGHT INTO UMZINTO PASS SET OF ROBOTS TURN RIGHT INTO MAIN ROAD, RIGHT INTO UMZINTO TAXI RANK DROP OFF LOAD RETURN
TO THE LMIZHINGE ON THE SAME DOLLTE. TO THE UMZUMBE ON THE SAME ROUTE.

12.3 22063U22067A00165443 - UMZUMBE TO PORT SHEPSTONE

EXIT 5 TO PORT SHEPSTONE.

EATI 3 TO FORT SINES.

FROM UMZUMBE TAXI RANK TO ALL VILLAGES WITHIN UMZUMBE, NAMES OF THE VILLAGES: KWAHLONGWA FAIRVIEW, MORRISION, MSWILILI,PEAK,STORE,ODEKE,MAGOG,GWABE,MAHLAHLANE,KWAAMDAKA,TRIBIAL COURT,COMMUNITY HALL,KWAMADLALA, PICK AND DROP PASSENGERS AND EXIST TO DIFFERENT DESTINATION PROCEED WITH DISO PASSING FAIRVIEW MISSION TURN RIGHT JOINING RI02 PROCEED STRAIGHT,ROBOT TURN RIGHT IMMEDIATE LEFT,RIGHT STRAIGHT TO THE TAXI RANK OFF LOAD AND BACK TO UMZUMBE.

12.4 22063U22067A00165445 - UMZUMBE TO PORT SHEPSTONE

EXIT 7 TO PORT SHEPSTONE
FROM UMZUMBE TAXI RANK TO ALL VILLAGES WITHIN UMZUMBE, NAMES OF THE VILLAGES: KWAHLONGWA FAIRVIEW, MORRISION,
MSWILILI,PEAK,STORE,ODEKE,MAGOG,OWABE,MAHLAHLANE,KWAAMDAKA,TRIBIAL COURT,COMMUNITY HALL,KWAMADLALA, PICK AND DROP
PASSENGERS AND EXIST TO DIFFERENT DESTINATION.OWABE PROCEED WITH DESP PASS ASSISI CLINIC STRAIGHT TO OSHABENI AND TAKE RIGHT
TURN TO BATSTONES DRIFT CROSS UMZIMKHULU BRIDGE TURN LEFT TO SUGSRMILL ROAD AND JOIN NELSON MANDELA DRIVE AND PROCEED TO
PORT SHEPSTONE TAXI RANK.

22063U22067A00165459 - UMZUMBE QWABE TO PORT SHEPSTONE 12.5

ALTERINATIVE EATH.
FROM UMZUMBE, QWABE TO PORT SHEPSTONEFROM UMZUMBE TAXI RANK TO ALL VILLAGES WITHIN UMZUMBE, NAMES OF THE VILLAGES:
KWAHLONGWA FAIRVIEW, MORRISION, MSWILILI,PEAK,STORE,ODEKE,MAGOG,QWABE,MAHLAHLANE,KWAAMDAKA,TRIBIAL COURT,COMMUNITY
HALL,KWAMADLALA, PICK AND DROP PASSENGERS AND EXIST TO DIFFERENT DESTINATION.PROCEED WITH DISS RIGHT TO LOISIANA ROAD PROCEED LOUISIANA INTERSECTION CROSS ST FAITS ROAD TO BATSTONES DRIFT ROAD UMZIMKHULU BRIDGE LEFT TO SUGARMILL ROAD AND JOIN NELSON MANDELA DRIVE AND PROCEED TO PORT SHEPSTONE.

22063U2206LS10165425 - UMZUMBE TO DURBAN 12.6

EXIT 1 TO DURBAN:
FROM UMZUMBE TAXI RANK TO ALL VILLAGES WITHIN UMZUMBE, NAMES OF THE VILLAGES: KWAHLONGWA FAIRVIEW, MORRISION,
MSWILILI,PEAK,STORE,ODEKE,MAGOG,QWABE,MAHLAHLANE,KWAAMDAKA,TRIBIAL COURT,COMMUNITY HALL,KWAMADLALA, PICK AND DROP
PASSENGERS AND EXIST TO DIFFERENT DESTINATION.PROCEED TO DISO PASSING FAIRVIEW MISSION,TURN LEFT JOINING RIO2 PROCEED WITH
R102 TURN RIGHT JOINING FREEWAY NO NORTH,TURN LEFT EXIT 51 JOINING MA TO DURBAN PROCEED STRAIGHT INTO BROOK STREET RANK NO 9 OFF LOAD AND LOAD PASSENGERS AND RETURN TO UMZUMBE RANK REVERSE ORDER.

12.7 22063U2206LS10165446 - UMZUMBE TO DURBAN AND WEMA

ALTERNATIVE EXIT

ALTERNATIVE EXTI.
FROM UMZUMBE JOINING FREEWAY TO DURBAN AND WEMAFROM UMZUMBE TAXI RANK TO ALL VILLAGES WITHIN UMZUMBE, NAMES OF THE
VILLAGES: KWAHLONGWA FAIRVIEW, MORRISION, MSWILILI,PEAK,STORE,ODEKE,MAGOG,QWABE,MAHLAHLANE,KWAAMDAKA,TRIBIAL
COURT,COMMUNITY HALL,KWAMADLALA, PICK AND DROP PASSENGERS AND EXIST TO DIFFERENT DESTINATION.PROCEED WITH \$\textit{D95}\$, RIGHT LOISIANA ROAD PROCEED WITH LOISIANA INTERSECTION TURN LEFT, IMMEDIATE LEFT INTO FREEWAY № NORTH PASS TOLLGATE CALLED UMTENTWENI JOIN FREEWAY № AND PROCEED TO NORMAL DESCRIPTION TO DURBAN AND WEMA.

12.8 22063U220B5600165434 - UMZUMBE TO MAGISTRATE COURT

EXIT 3 TO MAGISTRATE COURT

FROM UMZUMBE TAXI RANK TO ALL VILLAGES WITHIN UMZUMBE, NAMES OF THE VILLAGES: KWAHLONGWA FAIRVIEW, MORRISION, MSWILILI, PEAK, STORE, ODEKE, MAGOG, QWABE, MAHLAHLANE, KWAAMDAKA, TRIBIAL COURT, COMMUNITY HALL, KWAMADLALA, PICK AND DROP PASSENGERS AND EXIST TO DIFFERENT DESTINATION PROCEED WITH D50, PASSING FAIRIEW MISSION TURN LEFT JOINING R102, ISIPHOFU ROAD TURN LEFT OR RIGHT INTO MAGISTRATE COURT DROP, PICK AND RETURN IN REVERSE TO UMZUMBE.



LGKZNG13-2022-JUN **REGION: ALL**

12.9 22063U220B5700165444 - UMZUMBE TO WEMA

EXIT 6 TO WEMA

EXIT 6 TO WEMA
FROM UNIXUMBE TAXI RANK TO ALL VILLAGES WITHIN UMZUMBE, NAMES OF THE VILLAGES: KWAHLONGWA FAIRVIEW, MORRISION,
MSWILLI, PEAK, STORE, ODEKE, MAGOG, QWABE, MAHLAHLANE, KWAAMDAKA, TRIBIAL COURT, COMMUNITY HALL, KWAMADLALA, PICK AND DROP
PASSENGERS AND EXIST TO DIFFERENT DESTINATION, PROCEED WITH DISO PASSING FAIRVIEW MISSION TURN LEFT JOINING RIO2 PROCEED WITH
RIO2, TURN RIGHT JOINING FREEWAY Nº NORTH, PROCEED STRAIGHT TURN AT ISIPINGO LEFT TO JOYNER ROAD AND AT INTERSECTION TURN LEFT
INTO WEMA TAXI RANK OFFLOAD AND LOAD BACK TO UMZUMBE.



LGKZNG13-2022-JUN

REGION: ALL

1) Application Number: APP0141135

Applicant: SJ MKHIZE 3) ID NO. 7704025577081 Association: NOT AVAILABLE

Existing Licence Holder: NOT APPLICABLE 5)

ID NO. NOT APPLICABLE

Gazette Number: LGKZNG13-2022-JUN 2)

Applicant Address: 4) 346 UMKOMAAS 4170

Existing Licence Holder Address: NOT APPLICABLE 6)

Type of application: NEW OPERATING LICENCE 7)

9) Vehicle Type: OTHER

Region: ETHEKWENI AND ILEMBE 11)

Operating Licence Number: NOTAVAILABLE 8)

10) 1 X 0 (SEATED)

KZPRERC2871902 - SCHOLARS AND THEIR PERSONAL EFFECTS:

KZPRERC2871902 - SCHOLARS AND THEIR PERSONAL EFFECTS:
NO.1266 UMHLAMBAMASI ROAD TO HLENGISIZWE PRIMARY SCHOOL
THE VEHICLE START AT HOME HOUSE NO.1266 UMHLAMBAMASI ROAD AND TURN LEFT TO PICK 2 LEARNERS AT HOUSE NO.1264 PROCEED TO PICK
UP 4 LEARNERS AT HOUSE NO.1261, PASS ROMAN CATHOLIC CHURCH AND TURN LEFT TO JOIN SIDIYA HIGHWAY TO PICK UP LEARNERS AT HOUSE
NO.1189 AND TURN RIGHT TO JOIN TURN UMTHOMBE ROAD TO PICK UP 3 LEARNERS AT HOUSE NO.1238, THEN PROCEED STRAIGHT PASS MAGA
PLACE TO PICK UP 2 LEARNERS AT HOUSE NO.1225, THEN PROCEED STRAIGHT TO PICK UP 2 LEARNERS AT HOUSE NO.1224 PROCEED AND PICK UP
3 LEARNERS AT HOUSE NO.1207 PROCEED STRAIGHT PASS EVANGELIST CHURCH TO PICK UP 3 LEARNERS AT HOUSE NO.1210 PROCEED AND TURN
LEFT TO PHEPHETHA ROAD PROCEED AND TURN RIGHT TO JOIN SIDIYA HIGHWAY PROCEED STRAIGHT PASS KWA-NJAPHA TUCK SHOP, THEN
PROCEED STRAIGHT AND TURN LEFT TO JOIN SIBHAKADA ROAD THEN PROCEED STRAIGHT AND TURN RIGHT TO ACCESS ROAD TO ROAP PROCEED
STRAIGHT AND TURN LEFT TO JOIN ACCESS ROAD TO ROAP TO THEN PROCEED STRAIGHT WITH NZ PASS GALLER LEE RICH
THEN PROCEED STRAIGHT AND TURN LEFT TO JOIN VOYNER ROAD, THEN PROCEED STRAIGHT AND JUR FIELS ROAD PROCCED STRAIGHT ON
TURN LEFT TO JOIN M35, THEN PROCEED STRAIGHT GRANDPA TUCK-SHOP PROCEED STRAIGHT AND JUR PROCEED STRAIGHT AND TURN LEFT TO JOIN NOSTRAIGHT GRANDPA TUCK-SHOP PROCEED AND TURN RIGHT TO JOIN NOBBEZITHA ROAD PROCEED
STRAIGHT AND TURN LEFT TO JOIN SOST STREET PROCEED AND TURN LEFT TO JOIN STREET PROCEED AND TURN
RIGHT AND REACH HLENGISIZWE PRIMARY SCHOOL TO DROP OFF ALL LEARNERS.

THEN GO BACK TO PARK AND WAIT FOR SCHOOL DEPARTURE. USE THE SAME ROUTE IN THE AFTERNOON WHEN PICKING THEM UP FROM SCHOOL
TO DROP OFF THEM TO THEIR HOMES.



LGKZNG13-2022-JUN **REGION: ALL**

1) Application Number: APP0141166

Applicant: SM ZUNGU ID NO. 8409246278084 Association: NOT AVAILABLE 3)

Existing Licence Holder: NOT APPLICABLE ID NO. NOT APPLICABLE 5)

Type of application: NEW OPERATING LICENCE

Vehicle Type: METERED TAXI

11) Region: KING CETSHWAYO

2) Gazette Number: LGKZNG13-2022-JUN

Applicant Address: 4) P O BOX 1685 RICHARDS BAY 3900

Existing Licence Holder Address: NOT APPLICABLE 6)

Operating Licence Number: NOTAVAILABLE 8)

1 X 0-8 (SEATED) + 0 (STANDING) 10)

KZPRERC2870481 - FROM 14 HAIRBELL, AQUADENE IN RICHARDS BAY TO DIFFERENT DESTINATIONS WITHIN 50KM RADIUS AND RETURN.



LGKZNG13-2022-JUN **REGION: ALL**

1) Application Number: APP0141168

Applicant: SM ZUNGU ID NO. 8409246278084 Association: NOT AVAILABLE 3)

Existing Licence Holder: NOT APPLICABLE **ID NO.** NOT APPLICABLE 5)

Type of application: NEW OPERATING LICENCE

Vehicle Type: METERED TAXI

11) Region: KING CETSHWAYO

2) Gazette Number: LGKZNG13-2022-JUN

Applicant Address: 4) P O BOX 1685 RICHARDS BAY 3900

Existing Licence Holder Address: NOT APPLICABLE 6)

Operating Licence Number: NOTAVAILABLE 8)

1 X 0-8 (SEATED) + 0 (STANDING) 10)

12.1 KZPRERC2870481 - FROM 14 HAIRBELL, AQUADENE IN RICHARDS BAY TO DIFFERENT DESTINATIONS WITHIN 50KM RADIUS AND RETURN.



LGKZNG13-2022-JUN

REGION: ALL

Application Number: APP0141170 1)

Applicant: V SARABEAH 3) ID NO 6301065207082

Association: INNERCITY CIRCLE MINIBUS ASSOCIATION

Existing Licence Holder: NOT APPLICABLE 5) ID NO. NOT APPLICABLE

Type of application: NEW OPERATING LICENCE

Vehicle Type: MINIBUS 9)

11) Region: DURBAN CENTRAL

Gazette Number: LGKZNG13-2022-JUN 2)

Applicant Address: 4) 71 MEMBREY RD CLARE ESTATE DURBAN 4001

Existing Licence Holder Address: 6) NOT APPLICABLE

Operating Licence Number: NOTAVAILABLE 8)

1 X 15 (SEATED) + 0 (STANDING) 10)

12.1

2206LS2206LS00053080 - DURBAN ALICE STREET AND MARKET TO DURBAN44 C&D POINT ROAD
FROM RANK NO. 44B, SOUTH SIDE OF ALICE STREET AND MARKET ROAD CORNER TO RANK NO. 44D IN POINT ROAD AT FISHER STREET OR TO RANK
44C INTO POINT ROAD AT SOUTHAMPTON STREET.

ALONG ALICE STREET, INTO OLD FORT ROAD, LEFT INTO NMR AVENUE OR STANGER STREET, RIGHT INTO SOMTSEU ROAD, RIGHT INTO BRICKHILL ROAD/PLAYFAIR ROAD, RIGHT INTO OLD FORT ROAD, LEFT INTO BRICKHILL ROAD, INTO POINT ROAD, INTO RANK44D ON POINT ROAD AT FISHER STREET OR PROCEED TO RANK 44C ONTO POINT ROAD AT SOUTHAMPTON STREET.

FROM RANK 44A. SOUTH SIDE OF LEOPOLD STREET BEFORE MARKET ROAD TO RANK 44D INTO POINT ROAD AT FISHER STREET OR TO RANK44C INTO POINT ROAD AT SOUTHAMPTON STREET

INTO MARKET ROAD, LEFT INTO WEST STREET, RIGHT INTO POINT ROAD INTO RANK44D ON POINT ROAD AT FISHER STREET OR PROCEED TO RANK 44C INTO POINT ROAD AT SOUTHAMPTON STREET.

OR

INTO MARKET ROAD, LEFT INTO WEST STREET, LEFT INTO POINT ROAD, INTO BRICKHILL ROAD, RIGHT INTO SOMTSEU ROAD, RIGHT INTO BRICKHILL ROAD/PLAYFAIR ROAD, RIGHT INTO OLD FORT ROAD, LEFT INTO BRICKHILL ROAD, INTO POINT ROAD, INTO RANK44D ON POINT ROAD AT FISHER STREET OR PROCEED TO RANK 44C INTO POINT ROAD AT SOUTHAMPTON STREET.

2206LS2206LS00053081 - DURBAN RANK 44D POINT ROAD TO DURBAN RANKS 44A & 44B
FROM RANK 44D IN POINT ROAD AT FISHER STREET TO RANKS44A AND 44B, ALONG POINT ROAD, LEFT INTO PINE STREET, RIGHT INTO RUSSELL
STREET, LEFT INTO LEOPOLD STREET, [TO RANK44A ON, LEOPOLD STREET

INTO CANONGATE ROAD, RIGHT INTO WARWICK AVENUE, INTO CENTENARY ROAD, INTO MARKET ROAD, LEFT INTO ALICE STREET, TO RANI44B ON SOUTH EAST CORNER OF ALICE STREET AND MARKET ROAD.

ALONG POINT ROAD, INTO BRICKHILL ROAD, LEFT INTO SOMTSEU ROAD, LEFT INTO STREET, STREET, INTO PRINCE ALFRED STREET, RIGHT INTO ORDINANCE ROAD INTO LEOPOLD STREET TO RANK 44A ON LEOPOLD STREET.

FROM SOMTSUE ROAD LEFT INTO NMR AVENUE INTO WALNUT ROAD RIGHT INTO ORDINANCE ROAD- INTO LEOPOLD STREET – TO RANK 44A ON LEOPOLD STREET NEAR BEREA STATION

OR

LEOPOLD STREET, RIGHT INTO WARWICK AVENUE, INTO CENTENARY ROAD, "U" TURN BEFORE SYDENHAM ROAD BACK INTO CENTENARY ROAD, INTO MARKET ROAD, LEFT INTO ALICE STREET, TO RANK44B ON SOUTH EAST CORNER OF ALICE STREET AND MARKET ROAD.

FROM RANK 44C IN POINT ROAD AT SOUTHAMPTON STREET TO RANKS44A AND 44B.

ALONG POINT ROAD, INTO SHEPSTONE STREET, RIGHT INTO BELL STREET, LEFT INTO PRINCE STREET, INTO GILLESPIE STREET, LEFT INTO WEST STREET - INTO FAREWELL STREET, RIGHT INTO SMITH STREET, RIGHT INTO WARWICK AVENUE.

RIGHT INTO POINT ROAD, INTO BRICKHILL ROAD, LEFT INTO SOMTSEU ROAD, LEFT INTO - STANGER STREET, INTO PRINCE ALFRED STREET,

NMR AVENUE INTO WALNUT ROAD- RIGHT INTO ORDINANCE ROAD. INTO LEOPOLD STREET - TO RANK 44A ON LEOPOLD STREET NEAR BEREA STATION

RIGHT INTO WARWICK AVENUE, INTO CENTENARY ROAD, TURN RIGHT BEFORE SYDENHAM ROAD BACK INTO CENTENARY ROAD, INTO MARKET ROAD, LEFT INTO ALICE STREET, TO RANK44B ON SOUTH EAST CORNER OF ALICE STREET AND MARKET ROAD

ALONG POINT ROAD, INTO SHEPSTONE STREET INTO MAZZEPA STREET, RIGHT WINDER STREET, LEFT INTO POINT ROAD, LEFT INTO PINE STREET. RIGHT INTO RUSSELL STREET, LEFT INTO LEOPOLD STREET TO RANK44A ON LEOPOLD STREET NEAR BEREA STATION -

RIGHT INTO WARWICK AVENUE, INTO CENTENARY ROAD, "U"TURN BEFORE SYDENHAM ROAD BACK INTO CENTENARY ROAD, INTO MARKET ROAD, LEFT INTO ALICE STREET, TO RANK44B ON SOUTH EAST CORNER OF ALICE STREET AND MARKET ROAD.

NB: PASSENGERS TO BE PICKED UP/DROPPED OFF ALONG THE ROUTE, ONLY AT TAXI STOPS PROVIDED



LGKZNG13-2022-JUN

REGION: ALL

1) Application Number: APP0141176

Applicant: KA NXUMALO ID NO. 8208035479089 Association: NOT AVAILABLE 3)

Existing Licence Holder: NOT APPLICABLE 5)

ID NO. NOT APPLICABLE

Type of application: NEW OPERATING LICENCE

Vehicle Type: OTHER 9)

11) Region: ETHEKWENI AND ILEMBE

Gazette Number: LGKZNG13-2022-JUN 2)

Applicant Address: 4) DLAMBULA ROAD MAGABHENI UMKOMAAS 4170

Existing Licence Holder Address: 6)

Operating Licence Number: NOTAVAILABLE 8)

10) 1 X 0 (SEATED)

12.1

KZPRERC2871853 - SCHOLARS AND THEIR PERSONAL EFFECTS:
NO.85 DLAMBULA ROAD TO SHESIHSA PRIMARY SCHOOL
THE VEHICLE START FROM HOME HOUSE NO.85 DLAMBULA ROAD WITH 3 LEARNERS AND TURN LEFT TO PICK UP4 LEARNERS AT HOUSE NO.83
THEN PROCEED STRAIGHT TO PICK UP 2 LEARNERS AT HOUSE NO.79 PROCEED AND TURN LEFT TO JOIN UNNAMED ROAD TO PICK UP4 LEARNERS
AT HOUSE NO.72 THEN PROCEED STRAIGHT TO PICK UP 2 LEARNERS AT HOUSE NO.67 THEN PROCEED STRAIGHT TO PICK UP 3 LEARNERS AT
HOUSE NO.83 THEN PROCEED STRAIGHT AND TURN RIGHT TO JOIN UNNAMED ROAD TO PICK UP3 LEARNERS AT HOUSE NO.83 THEN PROCEED STRAIGHT AND TURN RIGHT TO JOIN SIDIYA HIGHWAY AND
PROCEED STRAIGHT AND JOIN SIBHAKADA ROAD PASS DURBAN METRO DEPOT AND TURN LEFT WITH SIBHAKADA AND TURN RIGHT TO JOIN SIDIYA
HIGH WAY THEN PROCEED STRAIGHT TURN LEFT AND REACH SHESIHSA PRIMARY SCHOOL TO DROP OFF ALL LEARNERS.
THEN GO BACK TO PARK AND WAIT FOR SCHOOL DEPARTURE. USE THE SAME ROUTE IN THE AFTERNOON WHEN PICKING THEM UP FROM SCHOOL
TO DROP OFF THEM TO THEIR HOMES.



LGKZNG13-2022-JUN REGION: ALL

	Province of KwaZulu-Natal		REGION: ALL
1)	Application Number: APP0141177	2)	Gazette Number: LGKZNG13-2022-JUN
3)	Applicant: BJ MAKHOBA ID NO. 7412045378080 Association: ESIKHAWINI TAXI ASSOCIATION	4)	Applicant Address: PO BOX 1376 ESIKHAWINI
5)	Existing Licence Holder: NOT APPLICABLE ID NO. NOT APPLICABLE	6)	3887 Existing Licence Holder Address: NOT APPLICABLE
7)	Type of application: NEW OPERATING LICENCE	8)	Operating Licence Number: NOTAVAILABLE
9)	Vehicle Type: MINIBUS	10)	1 X 15 (SEATED) + 0 (STANDING)
11)	Region: KING CETSHWAYO		
12.1	2207YW2207W300050647 - ESIKHAWINI TO RICHARDSBAY		
	DEPART ESIKHAWINI TAXI RANK, TURN LEFT INTO MTHOMBONI ROAD, DOWN THE B10 (P106), PAST MADLANKALA, TURN RIGHT INTO R34 (JOH INTO BULLION BOULEVARD, THEN TURN LEFT INTO TAXI CITY RANK RI	IN ROSS PAR	RKWAY), TURN LEFT WEST CENTRAL ARTERIAL CARRY STRAIGHT
12.2	2207YW2207W300050648 - ESIKHAWINI TO RICHARDS BAY VIA ALTON		
	2. DEPART ESIKHAWINI RANK, LEFT INTO MTHOMBONI ROAD, RIGHT IN THE B10 (P106), PAST MADLANKALA, TURN RIGHT INTO R34 (JOHN ROS ROAD, OFF LOADING AT BUS STOP (MARINGINI), RETURN. STRAIGHT ACROSS ALUMINA ALLEE, OFF LOADING AT AMALO DOLLAR DRIVE, TURN RIGHT AND LEFT INTO BULLION BOULEVARD AN ROUTE.	S PARKWAY GAMATED, EI), TURN RIGHT INTO ALUMINA ALLEË, 100 METRES AWAY FROM THE NGINE GARAGE, IKHWEZI DEPORT BELL, SHELL GARAGE, ZCBF,
12.3	2207YW2207W300050655 - ESIKHAWINI (MPEMBENI) TO RICHARDS BAY		
	DEPART ESIKHAWINI TAXI RANK, TURN RIGHT INTO MTHOMBONI ROAL MPEMBENI (LEXON TEA ROOM), TURN BACK ALONG D87, STRAIGHT D PARKWAY), TURN LEFT INTO WEST CENTRAL ARTERIAL, CARRY STRAI ALONG THE SAME ROUTE.	OWN THE B1	0 (P106), PAST MADLANKALA, TURN RIGHT INTO R34 (JOHN ROSS
12.4	2207YW2207XJ00050650 - ESIKHAWINI TO EMPANGENI RAIL		
	DEPART ESIKHAWINI RANK, TURN LEFT INTO MTHOMBONI ROAD, CARI R34 (JOHN ROSS PARKWAY), STRAIGHT INTO TANNER ROAD, OFF LOA RANK, OFF LOADING THEN TURN INTO MAIN ROAD, TURN LEFT AND RI STREET, THEN LEFT INTO LOT63 TAXI RANK, TURN RIGHT INTO NE (NG TO EMPANGNI CIRCLE, LEFT INTO TANNER ROAD, THEN RIGHT INTO B MAXWELL STREET, LEFT INTO LOT63, TAXI RANK EMPANGENI AND RE	DING AT KEN GHT GRANTI OYA X ROAD -RANK, TURN	ITUCKY, POST OFFICE, EMRICMOTÒRS AND TÚRN LEFT INTO B IAM HIGHWAY, BACK INTO 184, TURN RIGHT INTO MAXWELL S) STRAIGHT I RIGHT INTO TANNER ROAD, TURN LEFT INTO 184, RIGHT INTO
12.5	2207YW2207XJ00050654 - ESIKHAWINI TO EMPANGENI LOT63		
	DEPART ESIKHAWINI RANK, TURN LEFT INTO MTHOMBONI ROAD, STRA PARKWAY), STRAIGHT INTO MAIN ROAD, OFF LOADING AT SPEEDY, TU TOTAL GARAGE, TURN RIGHT INTO MAXWELL STREET, THEN LEFT INTO	IRN LEFT INT	O PRESIDENT SWART AVENUE, OFF LOADING AT CENTRAL PARK,
12.6	2207YW2207XJ00050657 - ESIKHAWINI (PORT DUNFORD) TO EMPANGE	NI	
	DEPART ESIKHAWINI RANK TO PORT DUNFORD, ALONG 1537 TO KWAM STRAIGHT TO MASONGO X ROADS, TURN LEFT INTO MDLEBE MPUMA, MADLANKAL, TURN LEFT INTO R34 (JOHN ROSS PARKWAY), TURN LEFT MOTORS, LEFT INTO B-RANK, BACK INTO MAIN ROAD, LEFT AND RIGHT INTO LOT 63 TAXI RANK EMPANGNI, AND RETURN ALONG THE SAME R	RIGHT INTO T INTO TANN T INTO GRAN	MELONI (P106), CARRY STRAIGHT DOWNTHE B10 (P106), PAST ER ROAD, OFFLOADING AT KENTUCKY, POST OFFICE, EMRIC
12.7	2207YW220B8L00179114 - ESIKHAWINI TO KWADLANGEZWA.		
	FROM ESIKHAWINI AND THEREAFTER TURNING INTO MTHOMBONI ROA ACROSS P2 (NGOYE ROAD) AND STRAIGHT INTO D361 AND THERE AFT (POST OFFICE) PICKING UP PASSENGERS AT KWADLANGEZWA TAXI R ROUTE DEPARTING KWADLANGEZWA TAXI RANK TO POST OFFICE, MF ROAD R102 TO ESIKHAWINI TAXI RANK SITUATED AT MTHOMBENI ROA RETURN ALONG THE SAME ROUTE IN RESPECT OF KTA, THE RETURN	ER TURNING ANK AND RE UNDO STRE D DROP OFF	I RIGHT TO UNGOYE UNIVERSITY, KWADLANGEZWA TAXI RANK TURN ALONG THE SAME ROUTE IN RESPECT OF ETA AND THE ET, PICK UP AND DROP OFF PASSENGERS, STRAIGHT TO CROSS AND PICK UP, PASSENGERS AT ESIKHAWINI TAXI RANK AND



LGKZNG13-2022-JUN

REGION: ALL

1) Application Number: APP0141182

Applicant: ST GUMBI 3) ID NO. 8701235828089 Association: NOT AVAILABLE

Existing Licence Holder: NOT APPLICABLE 5)

ID NO. NOT APPLICABLE

Type of application: NEW OPERATING LICENCE

Vehicle Type: OTHER 9)

11) Region: ETHEKWENI AND ILEMBE

Gazette Number: LGKZNG13-2022-JUN 2)

Applicant Address: 4) WARD 98 HLANZENI AREA UMKOMAAS 4170

Existing Licence Holder Address: 6)

Operating Licence Number: NOTAVAILABLE 8)

10) 1 X 0 (SEATED)

KZPRERC2871706 - SCHOLARS AND THEIR PERSONAL EFFECTS: 12.1

KZPRERC2871706 - SCHOLARS AND THEIR PERSONAL EFFECTS:
WARD 98 HLANZENI AREA TO MAGABHENI PRIMARY SCHOOL
THE VEHICLE STARTS AT HOME WARD98 HLANZENI AREA WITH 3 LEARNER TURN LEFT TO JOIN UNNAMED ROAD PROCEED STRAIGHT AT T-JUNCTION
TURN RIGHT TO JOIN JUNIPER ROAD PROCEED TO HOUSE NO.3845 JUNIPER ROAD AND PICK UP 4 LEARNERS PROCEED TO HOUSE NO.3849 JUNIPER
ROAD AND PICK UP 2 LEARNERS PROCEED TO HOUSE NO.3845 JUNIPER ROAD AND PICK UP 3 LEARNERS PROCEED STRAIGHT AT T-JUNCTION TURN
LEFT TO JOIN P197-3 PROCEED STRAIGHT PASS THE CROSS ROADS PROCEED STRAIGHT AT T-JUNCTION TURN LEFT TO JOIN VINNAMED ROAD
PROCEED TO HOUSE NO.5742 HLANZENI AREA MAKE A U-TURN PROCEED THEN TURN LEFT TO JEIN P197-3 PROCEED PASS SIYAVUKA
HARDWARE PROCEED STRAIGHT AT T-JUNCTION TURN LEFT TO JOIN SIDIYA HIGHWAY PROCEED STRAIGHT AT CROSS ROADS TURN LEFT STILL ON
SIDIYA HIGHWAY PROCEED AT T-JUNCTION TURN RIGHT STILL ON SIDIYA HIGHWAY PROCEED TO SHESHISA PRIMARY SCHOOL AND DROP OFF
LEARNERS PROCEED WITH THE SAME ROAD AT T-JUNCTION TURN LEFT TO JOIN WITHOMBE ROAD PROCEED STRAIGHT AT CROSS ROAD TURN
RIGHT TO JOIN IKHWEZI CRESCENT PROCEED TO MAGABHENI PRIMARY SCHOOL AND DROP OFF10 LEARNERS.

I RETURN HOME PARK THE VEHICLE WAIT FOR SCHOOL DEPARTURES. I USE THE SAME ROUTE TO DROP THEM OFF THEIR HOMES.



LGKZNG13-2022-JUN

REGION: ALL

1) Application Number: APP0141181

3) Applicant: ST GUMBI ID NO. 8701235828089 Association: NOT AVAILABLE

5) Existing Licence Holder: NOT APPLICABLE

ID NO. NOT APPLICABLE

7) Type of application: NEW OPERATING LICENCE

9) Vehicle Type: OTHER

11) Region: ETHEKWENI AND ILEMBE

2) Gazette Number: LGKZNG13-2022-JUN

4) Applicant Address: WARD 98 HLANZENI AREA UMKOMAAS 4170

6) Existing Licence Holder Address:

NOT APPLICABLE

8) Operating Licence Number: NOTAVAILABLE

10) 1 X 0 (SEATED)

12.1 KZPRERC2871755 - SCHOLARS AND THEIR PERSONAL EFFECTS:
WARD 98 HLANZENI AREA TO NAIDOO MEMORIAL PRIMARY SCHOOL
THE VEHICLE STARTS AT HOME HOUSE NUMBER WARD98 HLANZENI AREA TURN RIGHT TO JOIN UNNAMED ROAD PROCEED STRAIGHT AT TJUNCTION LEFT TO JOIN 300098 STREET PROCEED TO HOUSE NO.6819 AND PICK UP 3 LEARNERS PROCEED STRAIGHT AT T-JUNCTION TURN LEFT TC
JOIN P197-3 PROCEED STRAIGHT AT CROSS ROADS TURN LEFT TO JOIN UNNAMED ROAD PROCEED TO HOUSE NO.1572 HLANGZENI AREA AND PICK
UP 4 LEARNERS PROCEED TO HOUSE NO.1578 AND PICK UP 5 LEARNERS PROCEED STRAIGHT AT T-JUNCTION TURN RIGHT TO JOIN UNNAMED ROAD
PROCEED TO HOUSE NO.1668 AND PICK UP 3 LEARNERS PROCEED STRAIGHT AT CROSS ROADS TURN LEFT TO JOIN UNNAMED ROAD
PROCEED TO HOUSE NO.1782 PICK UP 4 LEARNERS PROCEED STRAIGHT AT CROSS ROADS TURN RIGHT TO JOIN UNNAMED ROAD PROCEED
TO HOUSE NO.1456 AND PICK UP 3 LEARNERS MAKE A U-TURN PROCEED AT CROSS ROADS TURN RIGHT TO JOIN UNNAMED ROAD PROCEED
TO HOUSE NO.1456 AND PICK UP 3 LEARNERS MAKE A U-TURN PROCEED AT CROSS ROADS TURN RIGHT TO JOIN UNNAMED ROAD PROCEED
TO HOUSE NO.1456 AND PICK UP 3 LEARNERS MAKE A U-TURN PROCEED AT CROSS ROADS TURN RIGHT TO JOIN UNNAMED ROAD PROCEED
TO HOUSE NO.1456 AND PICK UP 3 LEARNERS MAKE A U-TURN PROCEED TO P197-3 TURN LEFT PROCEED PASS GIANITS RECYCLING PROCEED AND
PASS THE ROBOTS PROCEED STRAIGHT TILL I REACH NAIDOO MEMORIAL PRIMARY SCHOOL AND DROP OFF ALL LEARNERS.
I RETURN HOME TO PARK THE VEHICLE AND WAIT FOR SCHOOL DEPARTURE. I USE THE SAME ROUTE TO DROP THEM OFF THEIR HOMES.



LGKZNG13-2022-JUN

REGION: ALL

1) Application Number: APP0141180

Applicant: ST GUMBI 3) ID NO. 8701235828089 Association: NOT AVAILABLE

Gazette Number: LGKZNG13-2022-JUN 2) 4)

Applicant Address: WARD 98 HLANZENI AREA MAGABHENI

4170

Existing Licence Holder: NOT APPLICABLE 5)

ID NO. NOT APPLICABLE

Existing Licence Holder Address: NOT APPLICABLE 6)

Type of application: NEW OPERATING LICENCE

8) Operating Licence Number: NOTAVAILABLE 10) 1 X 0 (SEATED)

Vehicle Type: OTHER

Region: ETHEKWENI AND ILEMBE 11)

KZPRERC2871804 - SCHOLARS AND THEIR PERSONAL EFFECTS:

KZPRERC2871804 - SCHOLARS AND THEIR PERSONAL EFFECTS:
WARD 98 HLANZENI AREA TO NAIDOOVILLE PRIMARY SCHOOL
THE VEHICLE STARTS AT HOME WARD98 HLANZENI AREA TURN RIGHT TO JOIN UNNAMED ROAD PROCEED STRAIGHT AT T-JUNCTION LEFT TO JOIN
300098 STREET PROCEED TO HOUSE NO.1688 AND PICK UP 4 LEARNERS PROCEED STRAIGHT AT T-JUNCTION TURN LEFT TO JOIN P97-3 PROCEED
STRAIGHT AT T-JUNCTION TURN LEFT STILL ON R97-3 PROCEED STRAIGHT AT T-JUNCTION TURN LEFT TO JOIN UNNAMED ROAD PROCEED THEN
TURN LEFT TO JOIN LUNGUZA ROAD PROCEED TO HOUSE NO.2016 AND PICK UP 4 LEARNERS PROCEED STRAIGHT AT CROSS ROADS TURN LEFT TO
JOIN NYONIKAYIPHUMI ROAD PROCEED TO HOUSE NO.3548 AND PICK UP 3 LEARNERS PROCEED TO HOUSE NO.3445 AND PICK UP 2 LEARNERS
PROCEED THEN TURN RIGHT TO JOIN UMSIKAZI ROAD PROCEED GO HOUSE NO.1876 AND PICK UP 2 LEARNER PROCEED STRAIGHT AT T-JUNCTION
TURN RIGHT TO JOIN UMHLAMBAMASI ROAD PASS MAGABHENI ST BRIDE ANGLICAN CHURCH PROCEED TO HOUSE NO.1956 AND PICK UP 4
LEARNERS PROCEED TO HOUSE NO.1981 AND PICK UP 3 LEARNERS PROCEED AT T-JUNCTION TURN RIGHT TO JOIN SIDIYA HIGHWAY PROCEED
STRAIGHT AT CROSS ROADS TURN RIGHT TO JOIN P97-3 PROCEED STRAIGHT AT T-JUNCTION TURN RIGHT STULL ON P97-3 PROCEED
STRAIGHT AT CROSS ROADS TURN RIGHT TO JOIN N97-3 PROCEED STRAIGHT AT T-JUNCTION TURN RIGHT TO JOIN MACLEAN STREET, PROCEED
STRAIGHT AT T-JUNCTION TURN LEFT TO JOIN P88 PASS THE ROBOTS PROCEED STRAIGHT AT THE ROBOTS TURN RIGHT TO JOIN MACLEAN STREET, PROCEED
STRAIGHT AT T-JUNCTION TURN LEFT TO JOIN MAIDOOVILLE PRIMARY SCHOOL.
I RETURN HOME TO PARK THE VEHICLE AND WAIT FOR SCHOOL DEPARTURE. I USE THE SAME ROUTE TO DROP THEM OFF THEIR HOMES.



LGKZNG13-2022-JUN

REGION: ALL

Operating Licence Number: LGKZN0403001718

Gazette Number: LGKZNG13-2022-JUN

Existing Licence Holder Address:

1 X 15 (SEATED) + 0 (STANDING)

Applicant Address:

34 MANZALI DRIVE

HILTON KWA-ZULU NATAL

3245

Application Number: APP0141201 1)

Applicant: PN NDLOVU 3) ID NO 5809190682087

Association: IMBALI UNIT 13 AND 15 TAXI ASSOCIATION

Existing Licence Holder: NOT APPLICABLE 5)

ID NO. NOT APPLICABLE

Type of application: NEW OPERATING LICENCE 7)

Vehicle Type: MINIBUS 9)

11) Region: UMGUNGUNDLOVU

22069J22068T00052431 - CHARTER SERVICE

FROM IMBALI 13 AND 13 TAXI RANK TO POINT WITHIN THE PROVINCE OF KZN ONLY. NO PICKING UP OR SETTING DOWN OF PASSENGERS EN ROUTE.

2)

4)

6)

8)

10)

12.2 22069J22068T00052428 - IMBALI 13 & 15 TO PIETERMARITZBURG

12.1

PHASE 1 INBOUND: FROM EKUTHULENI ROAD TERMINUS (KPE0195) TO SLATTER STREET TAXI TERMINAL (KPŒ023).

FROM: EKUTHULENI, SAMELA, PHEZULU, NOZULU, SAMELA, EKUTHULENI, ROUTE9, WILLOWFONTEIN, F.J. SITHOLE, SUTHERLAND, MOSES MABHIDA (EDENDALE), LANGALIBALELE (LONGMARKET), RETIEF, PIETERMARITZ, SLATTER STREET.

OUTBOUND: FROM SLATTER STREET TAXI TERMINAL (KPC0023) TO EKUTHULENI ROAD TERMINUS (KPE0195).

FROM: PIETERMARITZ, PINE, MOSES MABHIDA (EDENDALE), SUTHERLAND, F.J. SITHOLE, WILLOWFONTEIN, ROUTE9, EKUTHULENI.

ALTERNATE ROUTINGS

OUTBOUND:

A. FROM PIETERMARITZ, WEST STREET BUS / TAXI STATION, WEST, JABU NDLOVU (LOOP), MOSES MABHIDA (EDENDALE), SUTHERLAND, F.J. SITHOLE WILLOWFONTEIN ROUTE 9, EKUTHULENI.
B. FROM. PIETERMARITZ, WEST STREET BUS / TAXI STATION, WEST, BURGER, MOSES MABHIDA (EDENDALE), SUTHERLAND, F.J. SITHOLE, WILLOWFONTEIN, ROUTE 9, EKUTHULENI.
C. FROM PIETERMARITZ, WEST STREET BUS / TAXI STATION, WEST, PRINCE ALFRED, CAMPSDRIFT, MOSES MABHIDA (EDENDALE), SUTHERLAND, F.J. SITHOLE, WILLOWFONTEIN, ROUTE 9, EKUTHULENI.

12.3 22069J22068T00052426 - IMBALI TO PIETERMARITZBURG

PHASE 4

PHEZULU / NOZULU ROAD TERMINUS (KPE0006) TO SLATTER STREET TAXI TERMINAL (KPC0023).

FROM PHEZULU, N30, UNNAMED ROAD, N20, RETURN N30, PHEZULU, NOZULU, WILLOWFONTEIN, F.J. SITHOLE, SUTHERLAND, MOSES MABHIDA (EDENDALE), LANGALIBALELE (LONGMARKET), RETIEF, PIETERMARITZ, SLATTER STREET TAXI TERMINAL.

SLATTER STREET TAXI TERMINAL (KPC0023) TO PHEZULU / NOZULU ROAD TERMINUS. (KPE0006)

FROM SLATTER STREET, PIETERMARITZ, PINE, MOSES MABHIDA (EDENDALE), SUTHERLAND, F.J. SITHOLE,WILLOWFONTEIN, NOZULU, PHEZULU

ALTERNATE ROUTINGS.

OUTBOUND.

A. PIETERMARITZ, WEST STREET BUS / TAXI STATION, WEST, JABU NDLOVU (LOOP), MOSES MABHIDA (EDENDALE), SUTHERLAND, F.J. SITHOLE, WILLOWFONTEIN, ROUTE 9, ROUTE 6, N30, UNNAMED, N30, PHEZULU.

B. PIETERMARITZ, WEST STREET BUS / TAXI STATION, WEST, BURGER, MOSES MABHIDA (EDENDALE), SUTHERLAND, F.J. SITHOLE, WILLOWFONTEIN, ROUTE 9, ROUTE 6, N30, UNNAMED, PHEZULU.

C. PIETERMARITZ, WEST STREET BUS / TAXI STATION, WEST, PRINCE ALFRED, CAMPSDRIFT, MOSES MABHIDA (EDENDALE), SUTHERLAND, F.J. SITHOLE, WILLOWFONTEIN, ROUTE 9, ROUTE 6, N30, UNNAMED, N30, PHEZULU



LGKZNG13-2022-JUN

REGION: ALL

12.4 22069J22068T00052427 - IMBALI 13 & 15 TO PIETERMARITZBURG

STOCKS PHASE 2.3 & 4

INBOUND: FROM PHEZULU / NOZULU ROAD TERMINUS (KPE0006) TO SLATTER STREET TAXI TERMINAL (KPC0023).

FROM: PHEZULU, N42, UNNAMED ROAD, UNNAMED ROAD, RETURN UNNAMEND ROAD, N43, PHEZULU, NOZULU, WILLOFONTEIN F.J. SITHOLE, SUTHERLAND, MOSES MABHIDA (EDENDALE), LANGALIBALELE (LONGMARKET), RETIEF, PIETERMARITZ, SLATTER STREET.

OUTBOUND: FROM SLATTER STREET TAXI TERMINAL (KPC0023) TO PHEZULU / NOZULU ROAD TERMINUS(KPE0006).

FROM: PIETERMARITZ, PINE, MOSES MABHIDA (EDENDALE), SUTHERLAND, F.J. SITHOLE, WILLOWFONTEIN, NOZULU, PHEZULU.

ALTERNATE ROUTINGS

A. OUTBOUND FROM: PIETERMARITZ, WEST STREET BUS / TAXI STRATION, WEST, JABU NDLOVU (LOOP), MOSES MABHIDA (EDENDALE), SUTHERLAND, F.J. SITHOLE, WILLOWFONTEIN, NOZULU.

B. FROM: PIETERMARITZ, WEST STREET BUS/TAXI STATION, BURGER, MOSES MABHIDA (EDENDALE), SUTHERLAND, F. J. SITHOLE, WILLOWFONTEIN, NOZULU.

C. FROM: PIETERMARITZ, WEST STREET BUS/TAXI STATION, WEST, PRINCE ALFRED, CAMPSDRIFT, MOSES MABHIDA (EDENDALE), SUTHERLAND, F.J. SITHOLE, WILLOWFONTEIN, NOZULU

22069J22068T00052429 - IMBALI 13 & 15 TO PIETERMARITZBURG

4. UNIT 15

INBOUND: FROM EKUTHULENI ROAD TERMINUS (KPE0195) TO SLATTER STREET TAXI TERMINAL (KP©023).
ROUTE: EKUTHULENI, NGCWE, HLOMUKA, NGCWE, EKUTHULENI, ROUTE 9, Q7,Q5,Q4, CEDAR, RETURN CEDAR, YELLOWOOD, CEDAR, Q7, ROUTE 9, WILLOFONTEIN, F.J. SITHOLE, SUTHERLAND, MOSES MABHIDA (EDENDALE), LANGALIBALELE (LONGMARKET), RETIEF, PIETERMARITZ, SLATTER

OUTBOUND: FROM SLATTER STREET TAXI TERMINAL (KPC023) TO EKUTHULENI ROAD TERMINUS (KPE0195) ROUTE: PIETERMARITZ, PINE, MOSES MABHIDA (EDENDALE), SUTHERLAND, F.J. SITHOLE, WILLOWFONTEIN, ROUTE9, EKUTHULENI.

ALTERNATE ROUTINGS

A. PIETERMARITZ, WEST STREET BUS / TAXI STATION, WEST, JABU NDLOVU (LOOP), MOSES MABHIDA (EDENDALE), SUTHERLAND, F.J. SITHOLE, WILLOWFONTEIN, ROUTE 9, EKUTHULENI.

B. PIETERMARITZ, WEST STREET BUS/TAXI STATION, WEST, BURGER, MOSES MABHIDA (EDENDALE), SUTHERLAND, F.J. SITHOLE, WILLOWFONTEIN,

B. PIETERMARITZ, WEST STREET BOS/TAXI STATION, WEST, PRINCE ALFRED, CAMPSDRIFT, MOSES MABHIDA (EDENDALE), SUTHERLAND, F.J.
C. PIETERMARITZ, WEST STREET BUS/TAXI STATION, WEST, PRINCE ALFRED, CAMPSDRIFT, MOSES MABHIDA (EDENDALE), SUTHERLAND, F.J. SITHOLE, WILLOWFONTEIN, ROUTE9, EKUTHULENI.

12.6 22069.122068T00052430 - IMBALL13 & 15 TO PIETERMARITZBURG

5. SHAYAMOYA INBOUND: FROM PHEZULU / NOZULU ROAD TERMINUS (KPE0006) TO SLATTER STREET TAXI TERMINAL (KP@023). ROUTE: PHEZULU, N30, SIWELA, N33, N31 PHEZULU, NOZULU, WILLOWFONTEIN, F.J. SITHOLE, SUTHERLAND, EDENDALE, LONGMARKET, RETIEF,

PIETERMARITZ, SLATTER.

OUTBOUND: FROM SLATTER STREET TAXI TERMINAL (KPŒ023) TO PHEZULU / NOZULU ROAD TERMINUS (KPE0006). ROUTE: PIETERMARITZ, PINE, MOSES MABHIDA (EDENDALE), SUTHERLAND, F.J. SITHOLE, WILLOWFONTEIN, NOZULU.

ALTERNATE ROUTINGS.

OUTBOUND.

A. PIETERMARITZ, WEST STREET BUS / TAXI STATION, WEST, JABU NDLOVU (LOOP), MOSES MABHIDA (EDENDALE), SUTHERLAND, F.J. SITHOLE,

MILLOFONTEIN, NOZULU.

B. PIETERMARITZ, WEST STREET BUS / TAXI STATION, WEST, PRINCE ALFRED, CAMSDRIFT, MOESES MABHIDA (EDENDALE), SUTHERLAND, F.J. SITHOLE, WILLOWFONTEIN, NOZULU.

C. PIETERMARITZ, WEST STREET BUS / TAXI STATION, WEST, PRINCE ALFRED, CAMPSDRIFT, MOSES MABHIDA (EDENDALE), SUTHERLAND, F.J. C. PIETERMARITZ, WEST STREET BUS / TAXI STATION, WEST, PRINCE ALFRED, CAMPSDRIFT, MOSES MABHIDA (EDENDALE), SUTHERLAND, F.J.

SITHOLE, WILLOFONTEIN, NOZULU.



LGKZNG13-2022-JUN

REGION: ALL

Application Number: APP0141217 1)

Applicant: SRT MAKHAYE 3)

ID NO. 5810250358089 Association: UMHLANGA ROCKS DURBAN NORTH TAXI

ASSOCIATION

Existing Licence Holder: NOT APPLICABLE 5)

ID NO. NOT APPLICABLE

7) Type of application: NEW OPERATING LICENCE

Vehicle Type: MINIBUS 9)

Region: GREATER NORTH 11)

Gazette Number: LGKZNG13-2022-JUN 2)

Applicant Address: 4) 22 NORDALE PLACE NEWLANDS WEST DURBAN KWA-ZULU NATAL 4037

Existing Licence Holder Address: NOT APPLICABLE 6)

8) Operating Licence Number: LGKZN1403001264

10) 1 X 12 (SEATED) + 0 (STANDING)

2206U82206LS00054238 - CENTENARY ROAD TO UMHLANGA ROCKS

2206U82206LS00054238 - CENTENARY ROAD TO UMHLANGA ROCKS FROM TAXI RANK ON MARKET ROAD, LEFT INTO ALICE STREET, INTO OLD FORT ROAD, LEFT INTO MARKET ROAD, LEFT INTO STREET INTO MA, INTO NORTHWAY, RIGHT INTO BEACHWAY, LEFT INTO KENSINGTON DRIVE, INTO NEWPORT AVENUE, INTO WILLIAM CAMPBELL DRIVE, LEFT INTO ADDISON DRIVE, AND CONTINUE TO UMHLANGA ROCKS DRIVE.

RETURN ALONG ADDISON DRIVE, RIGHT INTO WILLIAM CAMPBELL DRIVE; INTO NEWPORT AVENUE, INTO KENSINGTON DRIVE, RIGHT INTO MARGARET MAYTOM AVENUE AND PROCEED TO UMHLANGA ROCKS DRIVE AND RETURN TO APPROVED RANK.

12.2 2206LS2206LS00054240 - REDHILL TO LA LUCIA

2206LS2006LS00054240 - REDHILL TO LA LUCIA
FROM AN APPROVED TAXI RANK ON BLACKBURN ROAD (RED HILL) ALONG BLACKBURN ROAD, INTO NORTHWAY, LEFT INTO BEACHWAY, LEFT INTO
KENSINGTON DRIVE, INTO NEWPORT AVENUE, RIGHT INTO AUBREY DRIVE, LEFT INTO DAVID AVENUE, LEFT INTO BREAMER AVENUE, RIGHT INTO
ARMSTRONG AVENUE, AND PROCEED TO LA-LUCIA RANK, OPPOSITE LA-LUCIA MALL FROM LA-LUCIA TAXI RANK INTO ARMSTRONG AVENUE RIGHT IN
WILLIAM CAMPBELL DRIVE, LEFT INTO ADDISON DRIVE LEFT INTO UMHLANGA ROCKS DRIVE, LEFT INTO NORTHWAY, INTO N.M.R AVENUE, INTO
WALNUT ROAD, RIGHT INTO MANSFIELD ROAD, RIGHT INTO MARKET ROAD AND PROCEED TO RANK ON MARKET ROAD, RETURN ROUTE SAME AS1.

2206LS2206LS00054243 - 3. UMHLANGA ROCKS TO DURBAN CBD. 12.3

> INTO TANAGER RIGHT INTO LAGOON DRIVE, RIGHT INTO LIGHTHOUSE ROAD RIGHT INTO UMHLANGA ROCKS DRIVE, LEFT INTO ADDISON DRIVE, PROCEED TO LA-LUCIA TAXI RANK, FROM LA LUCIA TAXI RANK INTO ARMSTRONG AVENUE, LEFT INTO WILLIAM CAMPBELL DRIVE, INTO NEWPORT AVENUE, INTO KENSINGTON DRIVE, RIGHT INTO BEACH WAY, LEFT INTO NOT N.M.R. AVENUE, INTO WALNUT ROAD, RIGHT INTO ORDINANCE ROAD, INTO LEOPOLD STREET, RIGHT INTO WARWICK AVENUE, INTO MARKET ROAD AND PROCEED TO THE RANK ON CENTENARY ROAL AND RETURN ALONG THE SAME ROUTE.

12.4 2206LS2206LS00054244 - 4, UMHLANGA VIA LA LUCIA TO DURBAN CBD.

> INTO TANAGER WAY, RIGHT INTO LAGOON DRIVE, RIGHT INTO LIGHTHOUSE ROAD, RIGHT INTO UMHLANGA ROCKS DRIVE, LEFT INTO ADDISON DRIVE, LEFT INTO WILLIAM CAMPBELL DRIVE, RIGHT INTO ARMSTRONG AVENUE AND PROCEED TO LA LUCIA TAXI RANK, BACK INTO ARMSTRONG AVENUE AND PROCEED TO LA LUCIA TAXI RANK, BACK INTO ARMSTRONG AVENUE, LEFT INTO BREAMAR AVENUE, RIGHT INTO DAVENUE, RIGHT INTO BREAMAR AVENUE, RIGHT INTO NORTHWAY, INTO BLACKBURN ROAD, AND LEFT INTO NORTHCOAST ROAD INTO UMGENI ROAD, RIGHT INTO LEOPOLD STREET, RIGHT INTO WARWICK AVENUE AND PROCEED TO THE RANK IN CENTENARY ROAD.

12.5 2206LS2206LS00054245 - 5. UMHLANGA VIA REDHILL TO DURBAN CBD.

> FROM: TANAGER WAY TO AN APPROVED TAXI RANK IN DURBAN INTO DURBAN, INTO TANAGER WAY , LEFT INTO LAGOON DRIVE, LEFT INTO NEWLANDS DRIVE , RIGHT INTO PARK DRIVE , LEFT INTO PROTLAND DRIVE , INTO HERALD , LEFT INTO CAMPBELL DRIVE , RIGHT INTO HERRWOOD DRIVE , INTO UMHLANGA ROCKS DRIVE , RIGHT INTO NORTHWAY , INTO BLACK BURN ROAD , LEFT INTO NORTH COAST ROAD , INTO UMGENI ROAD , RIGHT INTO LEOPOLD STREET, RIGHT INTO WARWICK AVENUE, INTO CENTENARY ROAD, TURN RIGHT AND PROCEED TO THE RANK ON CENTENARY

2206LS2206LS00054247 - 6. UMHLANGA VIA SOLDIERS WAY TO CENTENARY ROAD 12.6

FROM TANAGER WAY TO AN APPROVED TAXI RANK IN DURBAN, INTO TANAGER WAY, RIGHT INTO LAGOON DRIVE, RIGHT INTO LIGHTHOUSE ROADS, LEFT INTO THE M4, ALONG THE M4, INTO STANGER STREET, RIGHT INTO ORDANANCE ROAD, INTO LEOPOLD STEET, RIGHT INTO WARWICK AVENUE, INTO CENTENARY ROAD, TURN RIGHT AND PROCEED TO THE RANK ON CENTENARY ROAD.



LGKZNG13-2022-JUN

-	Transport Province of KwaZulu-Natal		REGION: ALL		
1)	Application Number: APP0141229	2)	Gazette Number: LGKZNG13-2022-JUN		
3)	Applicant: PN NTULI ID NO. 7510070733085 Association: MPUMALANGA AND DISTRICT TAXI ASSOCIATION	4)	Applicant Address: D1294 NGUNEZI ROAD MPUMALANGA T/SHIP HAMMERSDALE 3699		
5)	Existing Licence Holder: SN NTULI ID NO. 6505235499086	6)	Existing Licence Holder Address: D1294 HAMMERSDALE KWA-ZULU NATAL 3699		
7)	Type of application: DECEASED TRANSFER AND NEW OPERATING LICENCE	8)	Operating Licence Number: LGKZN1503000888		
9)	Vehicle Type: MINIBUS	10)	1 X 15 (SEATED) + 0 (STANDING)		
11)	Region: DURBAN WEST				
12.1	22065P22065Q00052034 - MPUMALANGA TAXI RANK TO CATO RIDGE AND A	BBATOI	а.		
	FROM MPUMALANGA TAXI RANK – MEYIWA MAIN ROAD, TURN LEFT 2011 SI TURN LEFT P423 / EDDY HAGAN, DRIVE INTO CATO RIDGE ABBATTOIR TAX	REET, 1 I RANK /	TURN RIGHT74095 STREET, TURN LEFT P385 BECOMING R103/P1-3, AND RETURN BACK ON THE SAME ROUTE.		
12.2	22065P22065F10052033 - MPUMALANGA – CAMPERDOWN.				
INBOUND: FROM MPUMALANGA. ROUTE: P385, N3, P418, CHURCH STREET, VR PLANK SQUARE TO CAMPERDOWN TAXI RANK- ADJACENT TO CAMPERDOWN STATION					
	OUTBOUND: FROM CAMPERDOWN TAXI RANK – ADJACENT TO CAMPERDOWN STATION (KPC0021) ROUTE: VR PLANK SQUARE, SHEPSTONE, BISHOP, P418, N3, P385 TO MPUMALANGA.				
12.3	12.3 22065P22065P00052035 - MPUMALANGA TAXI RANK TO UMLAAS ROAD.				
	TURN LEFT2011 STREET, TURN RIGHT74095 STREET, TURN LEFT				
ROUTE: GEORGEDALE, CATO RIDGE, CAMPERDOWN DESTINATION UMLAAS ROAD. OUTBOUND: FROM UMLAAS ROAD, R603, N3, MPUMALANGA / INCHANGA / CATO RIDGE OFF-RAMP – JOIN R103, TURN RIGHT GE MEYIWA MAIN ROAD. POLYTE CAMPERDOWN, CATO RIDGE, GEORGEDALE RESTINATION, MRIJAMA AND A TOWNSUM CATO RIDGE OF THE RESTINATION.					
12.4	ROUTE: CAMPERDOWN, CATO RIDGE, GEORGEDALE DESTINATION MPUMALANGA TOWNSHIP (ALL SECTIONS INCLUDING EMALANGENI). 4 22065P22019O10052040 - MPUMALANGA TAXI RANK TO MATATIELE.				
	INBOUND: FROM MPUMALANGA TAXI RANK, TURN RIGHT TO MEYIWA ROAI	D, TURN	LEFT TO GEORGEDALE ROAD, JOIN R03, N3 TO		
	PIETERMARITZBURG, AND TURN OFF TO R56 UMLAAS ROAD. ROUTE: RICHMOND, IXOPO, UMZIMKHULU, KOSTAD TO OFFLOAD MATATIELE, MARKET STREET, STATION ROAD, INTO MATATIELE TAXI RANK.				
	OUTBOUND: FROM MATATIELE TAXI RANK, STATION ROAD, MARKET ROAD ROUTE: UMLAAS ROAD, CAMPERDOWN, CATO RIDGE GEORGEDALE TO M				
12.5	22065K2206R400052047 - MPUMALANGA TO WESTMEAD.				
	FROM MPUMALANGA TAXI RANK ON MEYIWA MAIN ROAD, TURN LEFT2011 PASS MARIANHILL TOLL PLAZA, LEFT RICHMOND ROAD, LEFT WESTMEAD ROAD, LEFT SWANFIELD ROAD, LEFT INTO TAXI HOLDING ON COMMERCIA MPUMALANGA	ROAD, L	EFT ALEXANDER ROAD, RIGHT TRAFFORD ROAD, LEFT RICHMOND		
12.6	22065K2206LS00052048 - MPUMALANGA TAXI RANK TO DURBAN.				
	FROM MPUMALANGA TAXI RANK ON MEYIWA MAIN ROAD, TURN LEFT2011 PASS MARRIANHILL TOLL PLAZA, OR N3, LEFT M13, LEFT OLD MAIN ROAD F BEREA ROAD NORTH, RIGHT INTO BEREA ROAD, INTO WEST STREET, LEF STREET AND PINE STREET.	PINETOV	/N, RIGHT STAPLETON ROAD, LEFT M13, LEFT N3, TURN LEFT INTO		
	ALTERNATIVE ROUTE.				
	FROM BEREA ROAD NORTH, INTO OLD DUTCH ROAD, INTO ALICE STREET, SMITH STREET, RIGHT TURN RUSSELL STREET AND PROCEED TO RANK A STREET, LEFT TURN INTO N3, FROM THE N3 DRIVE BACKWARDS ON THE S	S ABOVI	E, RETURN TRIP- FROM RANK AT THE INTERSECTION OF PINE		



LGKZNG13-2022-JUN

REGION: ALL

12.7 22065P22068T10052032 - MPUMALANGA - PIETERMARITZBURG (VIA CHURCH STREET).

INBOUND: FROM MPUMALANGA, P385, N3, N3/P338 (UMLAAS ROAD) INTERCHANGE, N3, MARKET ROAD INTERCHANGE, N3, BHAMBATHA (GREYTOWN), CHURCH, MASUKWANA (EAST), BOOM STREET TO BOOM / RETIEF TAXI TERMINAL (KPŒ013).

OUTBOUND: FROM BOOM / TAXI TERMINAL (KP0013), BOOM STREET, MASUKWANA STREET (EAST), ECHO ROAD, ORTHMANN, NB, N3/P338 (UMLAAS ROAD), INTERCHANGE, N3, P385.

ALTERNATIVE - INBOUND

(A) P385, N3, P418, CHURCH STREET, VR PLANK SQUARE (CAMPERDOWN TAXI RANK KPX0021, VR PLANK SQUARE, SHEPSTONE, BISHOP, P418, N3 / P338 (UMLAAS ROAD) INTERCHANGE, N3, MARKET ROAD INTERCHANGE, N3, BHAMBATHA (GREYTOWN), CHURCH STREET, MASUKWANA (EAST),

(B) P385, N3, P418, CHURCH STREET, VR PLANK SQUARE (CAMPERDOWN TAXI RANK KPX0021), VR PLANK SQUARE, SHEPSTONE, BISHOP, P418, N3 / P338 (UMLAAS ROAD), INTERCHANGE, N3, MARKET ROAD INTERCHANGE, N3, ARMITAGE, CHATTERTON, BOSHOFF, BOOM STREET, RETIEF STREET, PIETERMARITZ STREET, PINE STREET, BOOM STREET.

(A) BOOM STREET, MASUKWANA (EAST), ECHO, ORTHMANN, N3, N3 / P338 (UMLAAS ROAD) INTERCHANGE, P418, CHURCH STREET, VR PLANK SQUARE, SHEPSTONE, BISHOP, P418, N3, P385.

RESTRICTIONS: ALONG MARKET ROAD, OFF-RAMP TO MARKET ROAD, ON-RAMP, ONLY OFFLOADING OF PASSENGERS IS PERMITTED. THE LOADING OF PASSENGERS ALONG THIS SECTION OF THE ROUTE IS NOT PERMITTED.

12.8 22065P22065P00052043 - MPUMALANGA TO HAMMERSDALE

FROM (ORIGIN): MPUMALANGA TAXI RANK ON MEYIWA MAIN ROAD, TURN LEFT2011 STREET, TURN RIGHT74095 STREET, TURN RIGHT P385, RIGHT TURN KELY ROAD, TURN LEFT ANDERSON ROAD ELANGENI INDUSTRIES AND RETURN BACK ON THE SAME ROUTE TO ALL UNITS WITHIN MPUMALANGA (INCLUDING EMALANGENI)

12.9 22065P2206RK00052046 - MPUMALANGA TAXI RANK TO PINETOWN.

> 8. FROM MPUMALANGA TAXI RANK ON MEYIWA MAIN ROAD, TURN LEFT2011 STREET, TURN RIGHT74095 STREET, TURN RIGHT P385, TURN RIGHT N3, LEFT M13, PASS EVERTON, MAYTIME STORES, KLOOF, LEFT TURN OLD MAIN ROAD, RIGHT ANDERSON ROAD, LEFT TURN STANFIELD LANE, RIGHT INTO HILL STREET BUS RANK AND RETURN BACK ON THE SAME ROUTE TO ALL UNITS WITHIN MPUMALANGA.



LGKZNG13-2022-JUN

REGION: ALL

Application Number: APP0141245 1) 3)

Applicant: FS MNGUNI ID NO. 5107145218085

Association: M.N.R (UMLAZI WEST) TAXI ASSOCIATION

Existing Licence Holder: NOT APPLICABLE ID NO. NOT APPLICABLE 5)

Type of application: NEW OPERATING LICENCE 7)

Vehicle Type: MINIBUS 9)

11) Region: NINGIZMU 2

Gazette Number: LGKZNG13-2022-JUN 2)

Applicant Address 4) J 347 UMLAZI T/SHIP P O UMLAZI 4066

Existing Licence Holder Address: NOT APPLICABLE 6)

Operating Licence Number: LGKZN1203000936 8)

1 X 15 (SEATED) + 0 (STANDING) 10)

2202IR2202IR00049126 - FROM THE CORNER OF NGQWELE ROAD AND UKHOZI ROAD (UMLAZI STATION), ALONG NGQWELE ROAD, INTO ROAD NO.1103, LEFT INTO ROAD NO.1204 AND PROCEED TO EZINDONGENI. 12.1

2202IR2202IR00049128 - FROM CORNER OF NGQWELE ROAD AND UKHOZI ROAD (UMLAZI STATION), ALONG NGQWELE ROAD, LEFT INTO MANGOSUTHU HIGHWAY, RIGHT INTO ROAD NO.1204, LEFT INTO ROAD NO.1203, INTO ROAD NO.1403, LEFT INTOPHILA NDWANDWE ROAD, LEFT INTO MANGOSUTHU HIGHWAY AND PROCEED TO EZINDONGENI. 12.2

2202IR2202IR00049129 - FROM THE CORNER OF NGQWELE ROAD AND UKHOZI ROAD (UMLAZI STATION), ALONG NGQWELE ROAD, INTO ROAD 12.3 NO.1103, RIGHT INTO MABHUDU ROAD, LEFT INTO MAANGALA ROAD, RIGHT INTO MAPHUTHA ROAD, AND RETURN ALONG MAPHITHA ROAD, LEFT INTO MARHUDU ROAD, RIGHT INTO MAPHUTHA ROAD, LEFT INTO MARHUDA ROAD, RIGHT INTO MARHUDA ROAD, RIGHT INTO ROAD NO.1103, LEFT INTO ROAD NO.1204 AND PROCEED TO EZINDONGENI.

2202IB2202IB00049123 - 2, FROM CORNER NGOWELE BOAD AND UKHOZI ROAD (UMLAZI STATION), ALONG UKHOZI ROAD, LEFT INTO MANGOSUTHU 12.4 HIGHWAY, AND PROCEED TO CORNER OF ROAD 1202 AND MANGOSUTHU HIGHWAY (EZINDONGÉNI).

2202IR2202IR00049124 - FROM THE CORNER OF NGQWELE ROAD AND UKHOZI ROAD (UMLAZI STATION), ALONG NGQWELE ROAD, RIGHT INTO MANGOSUTHU HIGHWAY, LEFT INTO JOSIAH DLAMINI ROAD, INTO ROAD NO.1102, LEFT INTO ROAD NO.1103, RIGHT INTO MANGOSUTHU HIGHWAY AN PROCEED TO EZINDONGENI.

2202IR2202IR00049125 - FROM THE CORNER OF NGQWELE ROAD AND UKHOZI ROAD (UMLAZI STATION), ALONG UKHOZI ROAD, RIGHT INTO MANGOSUTHU HIGHWAY, LEFT INTO JOSIAH DLAMINI ROAD, RIGHT INTO MPEVU ROAD, LEFT INTOROAD NO.108075 AND RETURN, LEFT INTO MPEVU ROAD, LEFT INTO SCQALABA AVENUE, RIGHT INTO MPEVU ROAD, RIGHT INTO ROAD NO.1002, LEFT INTO ROAD NO.1103, RIGHT INTO MANGOSUTHU 12.6 HIGHWAY AND PROCEED EZINDONGENI.

2202IR2202IR00049127 - FROM THE CORNER OF NGQWELE ROAD AND UKHOZI ROAD (UMLAZI STATION), ALONG NGQWELE ROAD, LEFT INTO MANGOSUTHU HIGHWAY, RIGHT INTO ROAD NO.1403, INTO ROAD NO.1203, RIGHT INTO ROAD NO.1204 AND PROCEED TO EZINDONGENI. 12.7

2202IR2202IR00049130 - FROM CORNER OF NGQWELE ROAD AND UKHOZI ROAD (UMLAZI STATION), ALONG NGQWELE ROAD, LEFT INTO MNAGOSUTHU HIGHWAY, LEFT INTO ROAD NO. 403, RIGHT INTO VENI YENI ROAD, RIGHT INTO SOLOMON MAHLANGU ROAD, LEFT INTO MANGOSUTHU HIGHWAY. 12.8

12.9 2202IR2202IR00049131 - FROM ALL THE ROUTES (1-) ABOVE INTO MANGOSUTHU HIGHWAY THEN:

LEFT INTO ROAD NO. 2003 AND PROCEED TO EMALWENI AND RETURN TO UMLAZI STATION ALONG ANY OF THE ROUTES ABOVE.

(B) UMSHIYENI HOSPITAL LEFT INTO ROAD LEADING TO EMSHIYENI HOSPITAL DROPPING OFF AND PICKING UP PASSENGERS AND RETURN TO UMLAZI STATION ALONG ANY OI THE ROUTES.

(C) EZIMIDIZINI TAXI HANKI.
RIGHT INTO VENI YENI ROAD, INTO ROAD NO 12, INTO OLD SOUTH COAST ROAD, TO REUNION STATION TO DROP OFF PASSENGERS AND RETURN ALONG OLD SOUTH COAST ROAD, INTO ROAD NO 12 AND PROCEED TO EZIMBUZINI TAXI RANK.

RETURN: FROM EZIMBUZINI TAXI RANK, INTO ROAD NO 12 INTO VENI YENI, MANGOSUTHU HIGHWAY AND PROCEED ALONG ANY ROUTES (1-9) ABOVE. 2202IR2206RK00049134 - UMLAZI TO PINETOWN. 12.10

11.1- VIA NEW GERMANY

MANGOSUTHU HIGHWAY, № FREEWAY, № (WESTERN FREEWAY), M13, LEFT INTO EDEN ROAD, OFF-RAMP RIGHT INTO STAPLETON ROAD, LEFT INTO OLD MAIN ROAD, RIGHT INTO ESKIM ROAD, LEFT INTO SHEPSTONE ROAD, RIGHT INTO CROMPTON STREET, RIGHT INTO HILL STREET AND PROCEED TO TAXI RANK.

MANGOSUTHU HIGHWAY, Nº FREEWAY, Nº WESTERN FREEWAY, MI3 LEFT INTO EDEN ROAD, OFF-RAMP RIGHT INTO STAPLETON ROAD, LEFT INTO OLD MAIN ROAD, LEFT INTO CROMPTON STREET, RIGHT INTO HILL STREET AND PROCEED TO TAXI RANK

MANGOSLITHILHIGHWAY IN FREEWAY IN WESTERN FREEWAY RIGHT INTO RICHMOND ROAD LEFT INTO WESTMEAD ROAD, RIGHT INTO ALBERT ROAD, LEFT INTO ALEXANDER ROAD, LEFT INTO TRAFFORD ROAD, RIGHT INTO GILLITS ROAD, LEFT INTO RICHMOND ROAD, INTO OLD MAIN ROAD, RIGHT INTO CROMPTON STREET, RIGHT INTO HILL STREET AND PROCEED TO THE TAXI RANK.

12.11 2202IR2202IR00049122 - M.N.R. UMLAZI WEST TAXI ASSOCIATION

DURBAN METRO-DURBAN METRO

FROM THE CORNER OF NQEWELE ROAD AND UKHOZI ROAD (UMLAZI STATION) ALONG NGQWELE ROAD, LEFT INTO ROAD NO804, INTO ZIHLAHLA ROAD, RIGHT INTO UKHOZI ROAD, LEFT INTO MANGOSUTHU HIGHWAY AND PROCEED TO CNR RD1202 AND MANGOSUTHU HIGHWAY (EZINDONGENI).



LGKZNG13-2022-JUN

REGION: ALL

12.12 2202IR21004R00049133 - UMLAZI TO DURBAN.

(I)PINE STREET NORTH TAXI RANK INTO THE M4. RIGHT INTO WEST STREET, FIELD STREET, PINE STREET

(I)PINE STREET NORTH TAXI RANK INTO THE M, RIGHT INTO WEST STREET, FIELD STREET, PINE STREET
(II)UNIVERSITY AVENUE TAXI RANK INTO M4, LEFT INTO MOORE ROAD, WARWICK AVENUE, ALICE STREET, SOLDIERS WAY, PINE STREET, RUSSELL
STREET, LEOPOLD ROAD, MARKET ROAD, SERVICE ROAD, UNIVERSITY AVENUE TAXI RANK.
(III)POINT ROAD INTO WEST STREET, RIGHT INTO POINT ROAD, WATERFRONT, RETURN ALONG POINT ROAD, INTO SHEPSTONE STREET, BAY
TERRACE, STANGER STREET, PINE STREET TO UNIVERSITY AVENUE OR PINE STREET.
(IV) DALTON TAXI RANK: M4 (SOUTHERN FREEWAY), LEFT EDWIN SWALES OFF. FAMP, RIGHT INTO SOUTH COAST ROAD, INTO EDWIN SWALES VC
DRIVE, INTO UMBILO ROAD, GALE STREET, MOORE ROAD, RIGHT INTO SYDNEY ROAD/ WILLIAMS ROAD TO DALTON TAXI RANK. ALTERNATIVELY
SOUTH COAST ROAD, WISELY ROAD, MAYDON ROAD, LEFT INTO MOORE ROAD, INTO WILLIAMS ROAD/SYDNEY ROAD, INTO DALTON ROAD TAXI RANK
(V)CLAIRWOOD
(A) CLAIRWOOD VIA MONTCLAIR - MANGOSUTHU HIGHWAY, LEFT OLD SOUTH COAST ROAD, LEFT INTO PENDLEBURY ROAD, RIGHT INTO LEICESTER

ROAD, LEFT INTO KENYON HOWDEN ROAD, RIGHT INTO MONTCLAIR ROAD, RIGHT INTO WOOD ROAD, INTO ROLAND CHAPMAN DRIVE, RIGHT INTO BLAMEY ROAD, RIGHT INTO SOUTH COAST ROAD, MANGOSUTHU HIGHWAY...UMLAZI.

(B) CLAIRWOOD - MANGOSUTHU HIGHWAY, OLD SOUTH COAST ROAD, SOUTH COAST ROAD, RIGHT INTO SIRDAR ROAD, AND RETURN ALONG SOUTH COAST ROAD, RIGHT INTO MANGOSUTHU HIGHWAY...UMLAZI.

RESTRICTION: NO PICKING UP OF PASSENGERS WITHIN THE MONTCLAIR AREA FROM ENTERING PENDLEBURY ROAD UNTIL REACHING SOUTH COAST ROAD.

(VI) JACOBS:

(A) MANGOSUTHU HIGHWAY, M (SOUTHERN FREEWAY), HIMALAYAS ROAD OFF-RAMP, RIGHT INTO

DURANTA ROAD, LEFT INTO LANSDOWNE ROAD, RIGHT INTO LERWICK ROAD, LEFT INTO CHAMBERLAIN

ROAD, LEFT INTO BLUFF ROAD, LEFT INTO SOUTH COAST ROAD OR RETURN ALONG SOME ROUTE TO UMLAZI.

(B) JACOBS VIA WERNA- MANGOSUTHU HIGHWAY, SOUTH COAST ROAD, RIGHT INTO HIMALAYAS ROAD, CONTINUE ALONG HIMALAYAS ROAD AND

CONTINUE AS PER BOUTE (A) AROVE

CONTINUE AS PER ROUTE (A) ABOVE. (VII) BLUFF

(MI)DLOTT.

MANGOSUTHU HIGHWAY, ME (SOUTHERN FREEWAY), HIMALAYAS OFF-RAMP INTO SERVICES ROAD, RIGHT INTO DURANTA ROAD, LEFT INTO TARA
ROAD, INTO GRAYS INN ROAD, AND PROCEED RIGHT INTO TARA ROAD, INTO RICHARSON ROAD, INTO WESELY ROAD LEFT INTO LIGHTHOUSE ROA
LEFT INTO BLUFF ROAD (MI6), AND PROCEED TO SOUTH COAST ROAD LEFT INTO SOUTH COAST ROAD, RIGHT INTO MANGOSUTHU HIGHWAY AND
PROCEED TO STARTING POINT AS PER THE FORWARD ROUTE IN REVERSE.

CONDITIONS: NO PICKING UP OF PASSENGERS ALONG THE ROUTE OTHER THAN THOSE D.



LGKZNG13-2022-JUN

REGION: ALL

Application Number: APP0141263 1)

Applicant: C MAKHUNGA 3) ID NO. 8112040599081

Association: ESIKHAWINI TAXI ASSOCIATION

Existing Licence Holder: SN MAKHUNGA ID NO. 7711085512080 5)

Gazette Number: LGKZNG13-2022-JUN 2)

Applicant Address: 4) P O BOX 23768 KWADLANGEZWA 3886

Existing Licence Holder Address: P.O. BOX 23768 6) DLANGEZWA, EMPANGENI

KWA ZULU-NATAL

3910

Type of application: DECEASED TRANSFER

Vehicle Type: MINIBUS

Operating Licence Number: LGKZN0703001199

1 X 15 (SEATED) + 0 (STANDING) 10)

Region: KING CETSHWAYO 11)

2207YW220B8L00179114 - ESIKHAWINI TO KWADLANGEZWA

FROM ESIKHAWINI AND THEREAFTER TURNING INTO MTHOMBONI ROAD ACROSS THE ROBOTS AND CARRYING STRAIGHT DI567 AND STRAIGHT ACROSS P2 (NGCYE ROAD) AND STRAIGHT INTO D361 AND THERE AFTER TURNING RIGHT TO UNGOYE UNIVERSITY, KWADLANGEZWA TAXI RANK (POST OFFICE) PICKING UP PASSENGERS AT KWADLANGEZWA TAXI RANK AND RETURN ALONG THE SAME ROUTE IN RESPECT OF ETA AND THE ROUTE DEPARTING KWADLANGEZWA TAXI RANK AND RETURN ALONG THE SAME ROUTE IN RESPECT OF ETA AND THE ROUTE DEPARTING KWADLANGEZWA TAXI RANK TO POST OFFICE, MFUNDO STREET, PICK UP AND DROP OFF PASSENGERS, STRAIGHT TO CROSS ROAD R102 TO ESIKHAWINI TAXI RANK SITUATED AT MTHOMBENI ROAD DROP OFF AND PICK UP, PASSENGERS AT ESIKHAWINI TAXI RANK AND RETURN ALONG THE SAME ROUTE IN RESPECT OF KTA, THE RETURN ROUTE FOR KTA SHALL EXACTLY BE SIMILAR AS THAT OF ETA BY DEFINITION.

2207YW2207W300050655 - ESIKHAWINI (MPEMBENI) TO RICHARDS BAY

DEPART ESIKHAWINI TAXI RANK, TURN RIGHT INTO MTHOMBONI ROAD, CARRY STRAIGHT ACROSS MDLEBE MPUMA ROBOTS ALONG 1897 TO MPEMBENI (LEXON TEA ROOM), TURN BACK ALONG 1897, STRAIGHT DOWN THE B10 (P106), PAST MADLANKALA, TURN RIGHT INTO 1894 (JOHN ROSS PARKWAY), TURN LEFT INTO WEST CENTRAL ARTERIAL, CARRY STRAIGHT TO BULLION BOULEVARD, THEN LEFT INTO TAXI CITY RANK RICHARDSBAY ALONG THE SAME ROUTE.

12.3 2207YW2207W300050647 - ESIKHAWINI TO RICHARDSBAY

DEPART ESIKHAWINI TAXI RANK, TURN LEFT INTO MTHOMBONI ROAD, RIGHT INTO MDLEBE MPUMA (EAST), INTO MELONI (R06). CARRY STRAIGHT DOWN THE B10 (P106), PAST MADLANKALA, TURN RIGHT INTO R34 (JOHN ROSS PARKWAY), TURN LEFT WEST CENTRAL ARTERIAL CARRY STRAIGHT INTO BULLION BOULEVARD, THEN TURN LEFT INTO TAXI CITY RANK RICHARDSBAY, RETURN ALONG THE SAME ROUTE.

12.4 2207YW2207XJ00050654 - ESIKHAWINI TO EMPANGENI LOT63

DEPART ESIKHAWINI RANK, TURN LEFT INTO MTHOMBONI ROAD, STRAIGHT INTO D1567, TURN RIGHT INTO N2, LEFT INTO R34 (JOHN ROSS PARKWAY), STRAIGHT INTO MAIN ROAD, OFF LOADING AT SPEEDY, TURN LEFT INTO PRESIDENT SWART AVENUE, OFF LOADING AT CENTRAL PARK, TOTAL GARAGE, TURN RIGHT INTO MAXWELL STREET, THEN LEFT INTO LOT63 TAXI RANK EMPANGENI AND RETURN ALONG THE SAME ROUTE.

2207YW2207W300050648 - ESIKHAWINI TO RICHARDS BAY VIA ALTON

2. DEPART ESIKHAWINI RANK, LEFT INTO MTHOMBONI ROAD, RIGHT INTO MDLEBE MPUMA (EAST), INTO MELONI (P106), CARRY ON STRAIGHT DOWN THE B10 (P106), PAST MADLANKALA, TURN RIGHT INTO R34 (JOHN ROSS PARKWAY), TURN RIGHT INTO ALUMINA ALLEE,100 METRES AWAY FROM THE ROAD, OFF LOADING AT BUS STOP (MARINGINI). RETURN, STRAIGHT ACROSS ALUMINA ALLEE, OFF LOADING AT AMALGAMATED, ENGINE GARAGE, IKHWEZI DEPORT BELL, SHELL GARAGE, ZCBF, DOLLAR DRIVE, TURN RIGHT AND LEFT INTO BULLION BOULEVARD AND TURN LEFT INTO TAXI RANK RICHARDSBAY, AND RETURN ALONG THE SAME

12.6 2207YW2207XJ00050650 - ESIKHAWINI TO EMPANGENI RAIL

DEPART ESIKHAWINI RANK, TURN LEFT INTO MTHOMBONI ROAD, CARRY STRAIGHT INTO D567, TURN RIGHT INTO № (FREEWAY), TURN LEFT INTO R34 (JOHN ROSS PARKWAY), STRAIGHT INTO TANNER ROAD, OFF LOADING AT KENTUCKY, POST OFFICE, EMRICMOTORS AND TURN LEFT INTO B RANK, OFF LOADING THEN TURN INTO MAIN ROAD, TURN LEFT AND RIGHT GRANTHAM HIGHWAY, BACK INTO R34, TURN RIGHT INTO MAXWELL STREET, THEN LEFT INTO LOTGS TAXI RANK, TURN RIGHT INTO NEW (NGOYA X ROADS) STRAIGHT

TO EMPANGNI CIRCLE, LEFT INTO TANNER ROAD, THEN RIGHT INTO B-RANK, TURN RIGHT INTO TANNER ROAD, TURN LEFT INTO R34, RIGHT INTO MAXWELL STREET, LEFT INTO LOT63, TAXI RANK EMPANGENI AND RETURN ALONG THE SAME ROUTE.

12.7 2207YW2207XJ00050657 - ESIKHAWINI (PORT DUNFORD) TO EMPANGENI

DEPART ESIKHAWINI RANK TO PORT DUNFORD, ALONG 1537 TO KWAMOLI TEA ROOM AND TURN BACK ALONG 1537, TURN LEFT INTO D1597, STRAIGHT TO MASONGO X ROADS, TURN LEFT INTO MDLEBE MPUMA, RIGHT INTO MELONI (P106), CARRY STRAIGHT DOWNTHE B10 (P106), PAST MADLANKAL, TURN LEFT INTO R34 (JOHN ROSS PARKWAY), TURN LEFT INTO TANNER ROAD, OFFLOADING AT KENTUCKY, POST OFFICE, EMRIC MOTORS, LEFT INTO B-RANK, BACK INTO MAIN ROAD, LEFT AND RIGHT INTO GRANTAM HIGHWAY, TURN RIGHT INTO MAXWELL STREET, THEN LEFT INTO LOT 63 TAXI RANK EMPANGNI, AND RETURN ALONG THE SAME ROUTE.



LGKZNG13-2022-JUN

REGION: ALL

	Province of KwaZulu-Natal		
1)	Application Number: APP0141265	2)	Gazette Number: LGKZNG13-2022-JUN
3)	Applicant: C MAKHUNGA ID NO. 8112040599081 Association: ESIKHAWINI TAXI ASSOCIATION	4)	Applicant Address: P O BOX 23768 KWADLANGEZWA 3886
5)	Existing Licence Holder: SN MAKHUNGA ID NO. 7711085512080	6)	Existing Licence Holder Address: P.O. BOX 23768 DLANGEZWA, EMPANGENI KWA ZULU-NATAL
			3910
7)	Type of application: DECEASED TRANSFER AND NEW OPERATING LICENCE	8)	Operating Licence Number: LGKZN0703000520
9)	Vehicle Type: MINIBUS	10)	1 X 14 (SEATED) + 0 (STANDING)
11)	Region: KING CETSHWAYO		
12.1	2207YW2207W300050655 - ESIKHAWINI (MPEMBENI) TO RICHARDS BAY		
	DEPART ESIKHAWINI TAXI RANK, TURN RIGHT INTO MTHOMBONI ROAD, CARRY STRAIGHT ACROSS MDLEBE MPUMA ROBOTS ALONG 1887 TO MPEMBENI (LEXON TEA ROOM), TURN BACK ALONG 1887, STRAIGHT DOWN THE B10 (P106), PAST MADLANKALA, TURN RIGHT INTO R34 (JOHN ROSS PARKWAY), TURN LEFT INTO WEST CENTRAL ARTERIAL, CARRY STRAIGHT TO BULLION BOULEVARD, THEN LEFT INTO TAXI CITY RANK RICHARDSBA' ALONG THE SAME ROUTE.		
12.2	2207YW2207W300050647 - ESIKHAWINI TO RICHARDSBAY		
	DEPART ESIKHAWINI TAXI RANK, TURN LEFT INTO MTHOMBONI ROAD, RIGHT INTO MDLEBE MPUMA (EAST), INTO MELONI (R06). CARRY STRAIGHT DOWN THE B10 (P106), PAST MADLANKALA, TURN RIGHT INTO R94 (JOHN ROSS PARKWAY), TURN LEFT WEST CENTRAL ARTERIAL CARRY STRAIGHT INTO BULLION BOULEVARD, THEN TURN LEFT INTO TAXI CITY RANK RICHARDSBAY, RETURN ALONG THE SAME ROUTE.		
12.3	2207YW2207XJ00050654 - ESIKHAWINI TO EMPANGENI LOT63		
	DEPART ESIKHAWINI RANK, TURN LEFT INTO MTHOMBONI ROAD, STRAIGHT INTO D1567, TURN RIGHT INTO N2, LEFT INTO R34 (JOHN ROSS PARKWAY), STRAIGHT INTO MAIN ROAD, OFF LOADING AT SPEEDY, TURN LEFT INTO PRESIDENT SWART AVENUE, OFF LOADING AT CENTRAL PARK, TOTAL GARAGE, TURN RIGHT INTO MAXWELL STREET, THEN LEFT INTO LOT63 TAXI RANK EMPANGENI AND RETURN ALONG THE SAME ROUTE.		
12.4	2207YW2207W300050648 - ESIKHAWINI TO RICHARDS BAY VIA ALTON		
	2. DEPART ESIKHAWINI RANK, LEFT INTO MTHOMBONI ROAD, RIGHT INTO M THE B10 (P106), PAST MADLANKALA, TURN RIGHT INTO R34 (JOHN ROSS PA ROAD, OFF LOADING AT BUS STOP (MARINGINI), RETURN. STRAIGHT ACROSS ALUMINA ALLEE, OFF LOADING AT AMALGAM, DOLLAR DRIVE, TURN RIGHT AND LEFT INTO BULLION BOULEVARD AND TU ROUTE.	ARKWAY ATED, EI), TURN RIGHT INTO ALUMINA ÄLLEË, 100 METRES AWAY FROM THE NGINE GARAGE, IKHWEZI DEPORT BELL, SHELL GARAGE, ZCBF,
12.5	2207YW2207XJ00050650 - ESIKHAWINI TO EMPANGENI RAIL		
	DEPART ESIKHAWINI RANK, TURN LEFT INTO MTHOMBONI ROAD, CARRY STRAIGHT INTO DI567, TURN RIGHT INTO N2 (FREEWAY), TURN LEFT INTO R34 (JOHN ROSS PARKWAY), STRAIGHT INTO TANNER ROAD, OFF LOADING AT KENTUCKY, POST OFFICE, EMRICMOTORS AND TURN LEFT INTO B RANK, OFF LOADING THEN TURN INTO MAIN ROAD, TURN LEFT AND RIGHT GRANTHAM HIGHWAY, BACK INTO 184, TURN RIGHT INTO MAXWELL STREET, THEN LEFT INTO LOT63 TAXI RANK, TURN RIGHT INTO DE NANK, TURN RIGHT INTO DE NANK, TURN RIGHT INTO TANNER ROAD, TURN LEFT INTO 14NNER ROAD, THEN RIGHT INTO B-RANK, TURN RIGHT INTO TANNER ROAD, TURN LEFT INTO 164, RIGHT INTO MAXWELL STREET, LEFT INTO LOT63, TAXI RANK EMPANGENI AND RETURN ALONG THE SAME ROUTE.		
12.6	2207YW2207XJ00050657 - ESIKHAWINI (PORT DUNFORD) TO EMPANGENI		
	DEPART ESIKHAWINI RANK TO PORT DUNFORD, ALONG 1537 TO KWAMOLI STRAIGHT TO MASONGO X ROADS, TURN LEFT INTO MDLEBE MPUMA, RIGH MADLANKAL, TURN LEFT INTO R34 (JOHN ROSP PARKWAY), TURN LEFT INT MOTORS, LEFT INTO B-RANK, BACK INTO MAIN ROAD, LEFT AND RIGHT INT INTO LOT 63 TAXI RANK EMPANGNI, AND RETURN ALONG THE SAME ROUTI	HT INTO O TANN O GRAN	MELONI (P106), CARRY STRAIGHT DOWNTHE B10 (P106), PAST ER ROAD, OFFLOADING AT KENTUCKY, POST OFFICE, EMRIC

9)



GAZETTE

REGION: ALL

Operating Licence Number: LKNKZN0155102

LGKZNG13-2022-JUN

1)	Application Number: APP0141272	2)	Gazette Number: LGKZNG13-2022-JUN
3)	Applicant: C MAKHUNGA ID NO. 8112040599081 Association: ESIKHAWINI TAXI ASSOCIATION	4)	Applicant Address: P O BOX 23768 KWADLANGEZWA 3886
5)	Existing Licence Holder: SN MAKHLINGA	6)	Existing Licence Holder Address:

5) Existing Licence Holder: SN MAKHUNGA ID NO. 7711085512080 6) Existing Licence Holder Address: P.O. BOX8275 DLANGEZWA, EMPANGENI KWA ZULU-NATAL KWA-ZULU NATAL 3910

7) Type of application: DECEASED TRANSFER AND NEW OPERATING LICENCE

Vehicle Type: MINIBUS 10) 1 X 15 (SEATED) + 0 (STANDING)

11) Region: KING CETSHWAYO

12.1 2207YW2207W300050647 - ESIKHAWINI TO RICHARDSBAY

DEPART ESIKHAWINI TAXI RANK, TURN LEFT INTO MTHOMBONI ROAD, RIGHT INTO MDLEBE MPUMA (EAST), INTO MELONI (R06). CARRY STRAIGHT DOWN THE B10 (P106), PAST MADLANKALA, TURN RIGHT INTO B4 (JOHN ROSS PARKWAY), TURN LEFT WEST CENTRAL ARTERIAL CARRY STRAIGHT INTO BULLION BOULEVARD, THEN TURN LEFT INTO TAXI CITY RANK RICHARDSBAY, RETURN ALONG THE SAME ROUTE.

12.2 2207YW2207W300050648 - ESIKHAWINI TO RICHARDS BAY VIA ALTON

2. DEPART ESIKHAWINI RANK, LEFT INTO MTHOMBONI ROAD, RIGHT INTO MDLEBE MPUMA (EAST), INTO MELONI (P106), CARRY ON STRAIGHT DOWN THE B10 (P106), PAST MADLANKALA, TURN RIGHT INTO R34 (JOHN ROSS PARKWAY), TURN RIGHT INTO ALUMINA ALLEE,100 METRES AWAY FROM THE ROAD, OFF LOADING AT BUS STOP (MARINGINI), RETURN. STRAIGHT ACROSS ALUMINA ALLEE, OFF LOADING AT AMALGAMATED, ENGINE GARAGE, IKHWEZI DEPORT BELL, SHELL GARAGE, ZCBF, DOLLAR DRIVE, TURN RIGHT AND LEFT INTO BULLION BOULEVARD AND TURN LEFT INTO TAXI RANK RICHARDSBAY, AND RETURN ALONG THE SAME

12.3 2207YW2207XJ00050654 - ESIKHAWINI TO EMPANGENI LOT63

DEPART ESIKHAWINI RANK, TURN LEFT INTO MTHOMBONI ROAD, STRAIGHT INTO D1567, TURN RIGHT INTO N2, LEFT INTO R34 (JOHN ROSS PARKWAY), STRAIGHT INTO MAIN ROAD, OFF LOADING AT SPEEDY, TURN LEFT INTO PRESIDENT SWART AVENUE, OFF LOADING AT CENTRAL PARK, TOTAL GARAGE, TURN RIGHT INTO MAXWELL STREET, THEN LEFT INTO LOT63 TAXI RANK EMPANGENI AND RETURN ALONG THE SAME ROUTE.

12.4 2207YW2207W300050655 - ESIKHAWINI (MPEMBENI) TO RICHARDS BAY

DEPART ESIKHAWINI TAXI RANK, TURN RIGHT INTO MTHOMBONI ROAD, CARRY STRAIGHT ACROSS MDLEBE MPUMA ROBOTS ALONG 1887 TO MPEMBENI (LEXON TEA ROOM), TURN BACK ALONG 1287, STRAIGHT DOWN THE B10 (P106), PAST MADLANKALA, TURN RIGHT INTO 134 (JOHN ROSS PARKWAY), TURN LEFT INTO WEST CENTRAL ARTERIAL, CARRY STRAIGHT TO BULLION BOULEVARD, THEN LEFT INTO TAXI CITY RANK RICHARDSBAY ALONG THE SAME ROUTE.

12.5 2207YW2207XJ00050657 - ESIKHAWINI (PORT DUNFORD) TO EMPANGENI

DEPART ESIKHAWINI RANK TO PORT DUNFORD, ALONG IS37 TO KWAMOLI TEA ROOM AND TURN BACK ALONG IS37, TURN LEFT INTO D1597, STRAIGHT TO MASONGO X ROADS, TURN LEFT INTO MDLEBE MPUMA, RIGHT INTO MELONI (P106), CARRY STRAIGHT DOWNTHE B10 (P106), PAST MADLANKAL, TURN LEFT INTO R34 (JOHN ROSS PARKWAY), TURN LEFT INTO TANNER ROAD, OFFLOADING AT KENTUCKY, POST OFFICE, EMRIC MOTORS, LEFT INTO B-PARNK, BACK INTO MAIN ROAD, LEFT AND RIGHT INTO GRANTAM HIGHWAY, TURN RIGHT INTO MAXWELL STREET, THEN LEFT INTO LOT 63 TAXI RANK EMPANGNI, AND RETURN ALONG THE SAME ROUTE.



LGKZNG13-2022-JUN

REGION: ALL

Application Number: APP0141275 1)

Applicant: VW MHLONGO 3) ID NO. 5310105881088 Association: NOT AVAILABLE

Existing Licence Holder: NOT APPLICABLE ID NO. NOT APPLICABLE 5)

Type of application: NEW OPERATING LICENCE 7)

Vehicle Type: OTHER

11) Region: ETHEKWENI AND ILEMBE

Gazette Number: LGKZNG13-2022-JUN 2)

Applicant Address: 4) 68 BARRON ROAD HILLCREST 3610

Existing Licence Holder Address: NOT APPLICABLE 6)

Operating Licence Number: NOTAVAILABLE 8)

1 X 0 (SEATED) 10)

KZPRERC2871657 - SCHOLARS AND THEIR PERSONAL EFFECTS:
NO.10111 UMGABABA TO DOON HEIGHTS PRIMARY SCHOOL
THE VEHICLE STARTS AT HOME HOUSE NO.10111 UMGABABA WITH 4 LEARNERS PROCEED TO HOUSE NO.10113 AND PICK UP 5 LEARNERS PROCEED
STRAIGHT AT T-JUNCTION TURN LEFT TO JOIN UNNAMED ROAD PROCEED TO HOUSE NO.11204 AND PICK UP 2 LEARNERS PROCEED TO HOUSE
NO.11204 AND PICK UP 3 LEARNERS PROCEED STRAIGHT AT HOUSE NO.10120 AND PICK UP 2 LEARNERS PROCEED TO HOUSE
NO.11204 AND PICK UP 3 LEARNERS PROCEED STRAIGHT AT T-JUNCTION TURN PROCEED STRAIGHT AT T-JUNCTION TURN RIGHT TO JOIN UNNAMED ROAD PASS MAKWANDE GARDEN SERVICES PROCEED AT HOUSE NO.12519 PICK UP 3 LEARNERS PROCEED STRAIGHT AT
T-JUNCTION TURN RIGHT TO JOIN UNNAMED ROAD PROCEED STRAIGHT AT T-JUNCTION TURN RIGHT TO JOIN WINKLE SPRUITT ROAD PROCEED STRAIGHT AT T-JUNCTION TURN LEFT TO JOIN KINGSWAY ROAD PROCEED STRAIGHT AT T-JUNCTION TURN LEFT TO JOIN KINGSWAY ROAD PROCEED STRAIGHT AT T-JUNCTION TURN RIGHT TO JOIN VEARY ROAD PROCEED STRAIGHT HEN TURN LEFT TO JOIN SAVORY AVENUE PROCEED STRAIGHT AT T-JUNCTION
TURN RIGHT TO JOIN VEARY ROAD PROCEED STRAIGHT THEN TURN LEFT TO JOIN SAN RAPHAEL AVENUE PROCEED STRAIGHT AT T-JUNCTION
LEFT TO JOIN LAMOND ROAD PROCEED STRAIGHT THEN TURN RIGHT TO JOIN SAN RAPHAEL AVENUE PROCEED STRAIGHT AT T-JUNCTION
LEFT TO JOIN LAMOND ROAD PROCEED STRAIGHT THEN TURN RIGHT TO JOIN VASCODA GAMA DRIVE PASS S. P BUILDING PROCEED
TO DOON HEIGHTS PRIMARY SCHOOL AND DROP OFF ALL LEARNERS
THEN RETURN HOME PARK THE VEHICLE AND WAIT FOR SCHOOL DEPARTURE. I USE THE SAME ROUTE TO DROP THEM OFF THEIR HOMES.

THEN RETURN HOME PARK THE VEHICLE AND WAIT FOR SCHOOL DEPARTURE. I USE THE SAME ROUTE TO DROP THEM OFF THEIR HOMES.



LGKZNG13-2022-JUN **REGION: ALL**

1) Application Number: APP0141284

Applicant: SM MDLULI ID NO. 7604255453088 Association: NOT AVAILABLE 3)

Existing Licence Holder: NOT APPLICABLE **ID NO.** NOT APPLICABLE 5)

Type of application: NEW OPERATING LICENCE

Vehicle Type: METERED TAXI

11) Region: KING CETSHWAYO

2) Gazette Number: LGKZNG13-2022-JUN

Applicant Address: 4) PO BOX 2403 ICHARDS BAY 3900

Existing Licence Holder Address: NOT APPLICABLE 6)

Operating Licence Number: NOTAVAILABLE 8)

1 X 0-8 (SEATED) + 0 (STANDING) 10)

KZPRERC2870677 - FROM B150 KWAMBONAMBI, NZALABANTU RESERVE IN RICHARDS BAY TO DIFFERENT DESTINATIONS WITHIN 50KM RADIUS AND RETURN.



LGKZNG13-2022-JUN

REGION: ALL

1) Application Number: APP0141327

3) Applicant: TT MHLONGO ID NO. 6504190463088

Association: KWA-MASHU TAXI OWNERS ASSOCIATION

5) Existing Licence Holder: VM MHLONGO

ID NO. 6701085290085

6) Existing Licence Holder Address: J1129 NQAYI ROAD

J1129 NQAYI ROAD KWAMASHU 4360

Applicant Address:

J 1129 NOAYI RD

KWA-MASHU 4359

7) Type of application: DECEASED TRANSFER AND NEW OPERATING

LICENCE

9) Vehicle Type: MINIBUS

11) Region: GREATER NORTH

8) Operating Licence Number: LGKZN1403001049

Gazette Number: LGKZNG13-2022-JUN

10) 1 X 15 (SEATED) + 0 (STANDING)

12.1 2206UW2206RK00048170 - KWA-MASHU TO PINETOWN

MALANDELA ROAD, INANDA ROAD, INANDA HIGHWAY, RIGHT INTO THE M9, ALONG M19, LEFT INTO SHEPSTONE ROAD, INTO BEVISS ROAD, RIGHT INTO OLD MAIN ROAD (M31), LEFT INTO CROMPTON STREET, RIGHT INTO HILL STREET AND PROCEED TO THE TAXI RANK IN HILL STREET.

2)

4)

12.2 2206UB21004R00048164 - FROM KWAMASHU SECTIONS C,D,& B,K & J AND L & M TO DURBAN

2.1 C, D & B:

UBUBANE ROAD, RIGHT INTO ISIGWEGWE ROAD, INTO ISIPINGO ROAD, LEFT INTO AMANZIMTOTI ROAD, LEFT INTO MALANDELA ROAD, INTO INANDA ROAD, INTO INANDA HIGHWAY, RIGHT INTO №, INTO WESTERN FREEWAY (NB) ALONG WESTERN FREEWAY (NB), LEFT TO BEREA ROAD NORTH, OLD DUTCH ROAD, ALICE STREET, RIGHT INTO GREY STREET, LEFT INTO COMMERCIAL, LEFT INTO FIELD TO SOLDIER'S WAY TAXI RANK.

ALTERNATIVELY.

FROM COMMERCIAL ROAD, RIGHT GARDNER STREET, RIGHT INTO PINE STREET INTO WESTERN FREEWAY.

ALTERNATIVELY.

MALANDELA ROAD, M25, N2, INTO WESTERN FREEWAY (N3).

2.2 K & J

NKONJANE ROAD, LEFT INTO SIGWACA ROAD, RIGHT INTO PHOTHWE ROAD, RIGHT INTO MPANGELE ROAD, LEFT INTO MCAKA ROAD, LEFT INTO MKHIWANE ROAD, RIGHT INTO NYALA ROAD, INTO UNDLONDLO ROAD, RIGHT INTO MALANDELA ROAD, INTO INTO INDANDA HIGHWAY, RIGHT INTO N2 INTO WESTERN FREEWAY (NB) EAST BOUND, ALONG TO WESTERN FREEWAY (NB), LEFT TO BEREA ROAD NORTH,INTO OLD DUTCH ROAD, ALICE STREET, RIGHT INTO GREY STREET, LEFT INTO COMMERCIAL, LEFT INTO FIELD, TO SOLDIERS WAY TAXI RANK.

ALTERNATIVELY

FROM COMMERCIAL ROAD, RIGHT INTO GARDNER STREET, RIGHT INTO PINE STREET TO WESTERN FREEWAY.

ALTERNATIVELY.

MALANDELA ROAD, M25, N2, INTO WESTERN FREEWAY (N3).

2.3. L & M

BHEJANE ROAD, RIGHT INTO HLOBANE ROAD, LEFT INTO LUTHULI ROAD, RIGHT INTO ZULU ROAD, LEFT INTO NTOMBELA ROAD, RIGHT INTO MALANDELA ROAD, INTO INANDA ROAD, INTO INANDA HIGHWAY, RIGHT INTO 1½ WESTERN FREEWAY (N3) EAST BOUND, ALONG TO WESTERN FREEWAY (N3), LEFT TO BEREA ROAD, INTO OLD DUTCH ROAD, ALICE STREET, RIGHT INTO GREY STREET, LEFT INTO COMMERCIAL, LEFT INTO FIELD STREET, TO SOLDIER'S WAY TAXI RANK.

ALTERNATIVELY

FROM COMMERCIAL ROAD, RIGHT INTO GARDNER STREET, RIGHT INTO PINE STREET TO WESTERN FREEWAY.

ALTERNATIVELY

MALANDELA ROAD, M25, N2, INTO WESTERN FREEWAY (N3),

ALTERNATIVELY

NYALA ROAD, LEFT INTO PHITHI, INTO MDONI ROAD, NYALA, INTO MBONDWE ROAD, RIGHT INTO SIBISI ROAD, INTO MKHWANAZI ROAD, LEFT INTO MAKHATHINI ROAD, LEFT INTO MIANGENI ROAD, LEFT INTO MISONDELIA ROAD INTO INANDA ROAD, INTOINANDA HIGHWAY, RIGHT INTO INTO INTO WESTERN FREEWAY (NB), LEFT TO BEREA ROAD NORTH, INTO OLD DUTCH ROAD, ALICE STREET, RIGHT INTO GREY STREET, LEFT INTO COMMERCIAL, LEFT INTO FIELD STREET, TO SOLDIER'S WAY TAXI RANK.

ALTERNATIVELY.

FROM COMMERCIAL ROAD, RIGHT INTO GARDNER STREET, RIGHT INTO PINE STREET TO WESTERN FREEWAY.

ALTERNATIVELY.

MALANDELA ROAD, M25, N2 INTO WESTERN FREEWAY (N3).



LGKZNG13-2022-JUN

REGION: ALL

12.3 2206UW21004R00048158 - KWA-MASHU TOWNSHIP TO DURBAN

FROM KWA-MASHU TAXI RANK, INTO MALANDELA ROAD, INTO INANDA ROAD, INTO INANDA HIGHWAY, RIGHT INTO **B.** INTO WESTERN FREEWAY (NS) ALONG THE WESTERN FREEWAY (NS), LEFT INTO BEREA ROAD NORTH, INTO OLD DUTCH ROAD, ALICE STREET, RIGHT INTO GREY STREET, LEFT INTO COMMERCIAL, LEFT INTO FIELD STREET TO SOLDIER'S WAY TAXI RANK.

FROM COMMERCIAL ROAD, TURN RIGHT INTO GARDNER STREET, RIGHT INTO PINE STREET TO WESTERN FREEWAY.

FROM SOLDIER'S WAY TAXI RANK, TO FIELD STREET, LEFT INTO LEOPOLD STREET, TO CANNONGATE ROAD, INTO WESTERN FREEWAY (8), INTO N2, INANDA ROAD OFF-RAMP, INANDA HIGHWAY, MALANDELA ROAD.

12.4 2206UW2206UW00048169 - KWA-MASHU TO STANGER

FROM APPROVED TAXI RANK IN KWA-MASHU TO APPROVED TAXI RANK IN STANGER TO VERULAM
ALONG MALANDELA ROAD, RIGHT INTO M25, LEFT INTO THE N2, ALONG THE N2 LEFT INTO M41, ALONG THE M41 RIGHT INTO WICK STREET, LEFT INTO
IRELAND STREET, RIGHT INTO WICK STREET, RIGHT INTO RIO2, PROCEED ALONG R102, PROCEED ALONG R102 TO STANGER DIRECT AND RETURN.

12.5 2206UW2206M100048173 - KWA-MASHU TO POINT

INWARDS: FROM KWA-MASHU TAXI RANK INTO MALANDELA ROAD, INTO M25 INTO NORTH COAST ROAD, INTO UMGENI ROAD, LEFT INTO ARGYLE ROAD, RIGHT INTO BRICKHILL ROAD, INTO POINT ROAD, DIRECT AND RETURN.

OUTWARDS: FROM POINT ROAD, RIGHT INTO BAY TERRACE ROAD, RIGHT INTO STANGER STREET, INTO ARGYLE ROAD, INTO UMGENI ROAD, INTO M25, LEFT INTO MALANDELA ROAD, INTO KWA-MASHU TAXI RANK.

12.6 2206UW2206UD00048176 - KWA-MASHU TOWNSHIP TO KWA-MASHU L & M

FROM KWA-MASHU TO CROSSROADS.

KWA-MASHU TAXI RANK TO CROSSROAD VIA MALANDELA ROAD, LEFT INTO BHEJANE ROAD, RIGHT INTO HLOBANE ROAD, LEFT INTO NDLONDLO ROAD, LEFT INTO LUTHULI ROAD, RIGHT INTO ZULU ROAD, LEFT INTO NTOMBELA ROAD INTO MALANDELA ROAD (CROSSROAD TAXI RANK).

10.2 FROM KWA-MASHU TO M SECTION (NHLUNGWANE).

FROM KWA-MASHU TAXI RANK VIA MALANDELA ROAD LEFT INTO BHEJANE ROAD, LEFT INTO NYALA ROAD LEFT INTO MPUKANE ROAD, RIGHT INTO NYALA ROAD, LEFT INTO BUNGEZI ROAD, RIGHT INTO NTUZUMA ACCESS ROAD, RIGHT INTO M25, INTO BESTER TAXI RANK AND RETURN ALONG THE SAME ROUTE.

10.3 FROM KWA-MASHU TO BESTER

FROM KWA-MASHU TAXI RANK TO BESTER VIA MALANDELA ROAD, INTO BHEJANE ROAD, LEFT INTO SIBISI ROAD, RIGHT INTO NYALA ROAD, RIGHT INTO BUNGEZI ROAD, RIGHT INTO NTUZUMA ACESS ROAD, TO BESTER RANK AND RETURN ALONG THE SAME ROUTE.

10.4 FROM KWA-MASHU TO L SECTION

KWA-MASHU TAXI RANK INTO MALANDELA ROAD, INTO BHEJANE ROAD, LEFT INTO NYALA ROAD, INTO MBONDWE ROAD,RIGHT INTO INGCEBO DRIVE, LEFT INTO IMBONDWE ROAD, LEFT INTO PHITHI ROAD,DIRECT AND RETURN.

10.5 FROM KWA-MASHU TAXI RANK TO N SECTION.

FROM KWA-MASHU TAXI RANK INTO MALANDELA ROAD, INTO BHEJANE ROAD, LEFT INTO NYALA ROAD, INTO UNDIYAZANA DRIVE, LEFT INTO MBONDWE ROAD, LEFT INTO EGUGWINI STREET, LEFT INTO UMATHINTA DRIVE, LEFT INTO IBOHLOLOLO DRIVE, AND RETURN ALONG THE SAME ROUTE.

10.6 KWA-MASHU TAXI RANK TO K & J.

FROM KWA-MASHU TAXI RANK INTO MALANDELA ROAD, RIGHT INTO MKHIWANE ROAD, LEFT INTO MCAKA ROAD, RIGHT INTO MPANGELE ROAD, LEFT INTO PHOTHWE ROAD, LEFT INTO QOPHAMUTHI ROAD, LEFT INTO SAGWACA ROAD, RIGHT INTO NKONJANE ROAD LEFT INTO MALANDELA ROAD, IAND RETURN TO THE RANK.

12.7 2206UW2206RK00048168 - KWA-MASHU TO PINETOWN

3 A. FROM APPROVED TAXI RANK IN KWA-MASHU TO APPROVED TAXI RANK IN PINETOWN VIA BESTER, CROSSROADS DIRECT AND RETURN.ALONG MALANDELA ROAD, LEFT INTO BHEJANE ROAD, ALONG BHEJANE ROAD, LEFT INTO SIBISI ROAD, RIGHT INTO NYALA ROAD, RIGHT INTO BHUNGEZI ROAD, RIGHT INTO NTUZUMA ACCESS, RIGHT INTO M25 ON- RAMP AND PROCEED TO BESTER'S TAXI RANK.

ALONG MALANDELA ROAD, LEFT INTO BHEJANE ROAD, RIGHT INTO ZULU ROAD, LEFT INTO NTOMBELA ROAD, LEFT INTO MALANDELA ROAD AND PROCEED TO CROSSROADS TAXI RANK.

FROM THE RANK AT KWA-MASHU STATION ALONG ANY OF THE ROUTES ABOVE INTO AND ALONG MALANDELA ROAD, INTO INANDA ROAD, RIGHT INTO THE N2, RIGHT INTO M19, ALONG THE M19, INTO ST.JOHN AVENUE, RIGHT INTO OLD MAIN ROAD (M81), LEFT INTO CROMPTON ROAD, RIGHT INTO HILL STREET AND PROCEED TO THE TAXI RANK.

12.8 2206UW2206U200048172 - KWA-MASHU TO VERULAM

KWA-MASHU STATION, INTO MALANDELA ROAD, INTO HUNSLET ROAD, RIGHT INTO ABERDARE DRIVE, LEFT INTO PHOENIX HIGHWAY, LEFT INTO 1802, ALONG R102, RIGHT INTO WICKS STREET, LEFT INTO IRELAND STREET, RIGHT INTO MOSS STREET RIGHT INTO WICKS STREET, LEFT INTO R02, ALONG R102, RIGHT INTO NORTHERN DRIVE, RIGHT INTO PHOENIX HIGHWAY, RIGHT INTO INDUSTRIAL PARK ROAD, INTO NTUZUMA ACCESS ROAD, LEFT INTO BHUNGEZI ROAD, LEFT INTO MYALA, RIGHT INTO BHEJANE ROAD AND PROCEED TO THE RANK ON MALANDELA ROAD AT KWA-MASHU

12.9 2206UW2206UJ00048174 - KWA-MASHU TO KWA-MASHU B D

FROM KWA-MASHU B RANK TO KWA-MASHU TAXI RANK (UMSUNDUZI ROAD) INTO AMANZIMTOTI ROAD, UBUBANE ROAD, LEFT INTO ISIHLABELELO ROAD, LEFT INTO SIKHINDI ROAD, LEFT INTO GIYA ROAD, RIGHT INTO PHEPHELO ROAD, RIGHT INTO MOHINO ROAD, RIGHT INTO HABATHA ROAD, RIGHT INTO SIKHINDI ROAD AND BACK TO ISIHLABELELO ROAD, VIA UMBANDO ROAD, INTO SIGWEGWE ROAD, INTO UMSUNDUZI ROAD TO KWA-MASHU TAXI RANK (UMSUNDUZI RANK) AND BACK WITH THE SAME ROUTE TO C,B & D.



LGKZNG13-2022-JUN REGION: ALL

| 12.10 | 2206UW2206UW00048175 - CROSSROADS TO KWA-MASHU

FROM CROSSROADS TAXI RANK TO C & D VIA MALANDELA ROAD, INTO UBUBANE ROAD, RIGHT INTO SIGWEGWE ROAD, LEFT INTO INGOME ROAD, RIGHT INTO AMANZIMTOTI ROAD, RIGHT INTO ISIPINGO ROAD AND RETURN BACK ALONG THE SAME ROUTE.

FROM CROSSROADS TAXI RANK TO KWA-MASHU STATION VIA MALANDELA ROAD, RIGHT INTO NTOMBELA ROAD, RIGHT INTO ZULU ROAD, LEFT INTO LUTHULI ROAD, RIGHT INTO NDLONDLO ROAD, RIGHT INTO HLOBANI ROAD, LEFT INTO BHEJANE ROAD INTO KWA-MASHU TAXI RANK (MALANDELA ROAD) AND RETURN ALONG THE SAME ROUTE.

CONTINUES ON PAGE 130 OF BOOK 2

Printed by and obtainable from the Government Printer, Bosman Street, Private Bag X85, Pretoria, 0001. Contact Centre Tel: 012-748 6200. eMail: info.egazette@gpw.gov.za Publications: Tel: (012) 748 6053, 748 6061, 748 6065



Vol: 16

KwaZulu-Natal Province KwaZulu-Natal Province Isifundazwe saKwaZulu-Natali

Provincial Gazette • Provinsiale Koerant • Igazethi Yesifundazwe

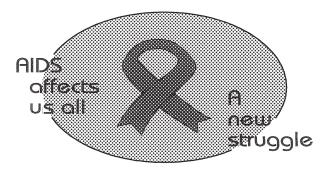
(Registered at the post office as a newspaper) • (As 'n nuusblad by die poskantoor geregistreer) (Irejistiwee njengephephandaba eposihhovisi)

PIETERMARITZBURG

28 JULY 2022 28 JULIE 2022

Part 2 of 3

We all have the power to prevent AIDS



Prevention is the cure

AIDS HEWUNE

No: 2434

0800 012 322

DEPARTMENT OF HEALTH

N.B. The Government Printing Works will not be held responsible for the quality of "Hard Copies" or "Electronic Files" submitted for publication purposes





3)



GAZETTE

LGKZNG13-2022-JUN

REGION: ALL

Application Number: APP0141339 1)

> Applicant: N NGOBESE ID NO. 8601021355083 Association: NOT AVAILABLE

Existing Licence Holder: NOT APPLICABLE ID NO. NOT APPLICABLE 5)

Type of application: NEW OPERATING LICENCE

Vehicle Type: MINIBUS

11) Region: AMAJUBA

Gazette Number: LGKZNG13-2022-JUN 2)

Applicant Address: 4) L387 SECTION 7 MADADENI 2951

Existing Licence Holder Address: NOT APPLICABLE 6)

Operating Licence Number: NOTAVAILABLE 8)

1 X 15 (SEATED) + 0 (STANDING) 10)

KZPRERC2869795 - SCHOLARS AND THEIR PERSONAL EFFECTS:
HOUSE NO:1387 ML26 STREET, MADADENI TO S.E VAWDA PRIMARY SCHOOL
STARTING TIME IN THE MORNING 5-45AM FROM MADADENI SECTION 7 HOUSE NO:1387 STREET ML26 TURN RIGHT TO JOIN INKOSI NJ NGUBASNE
ROAD AND TURN RIGHT AT INKOSI BHUNGANE ROAD AT THE FOUR WAY STOP TURN LEFT AND TURN LEFT ON MM TURN RIGHT ON MM9 HOUSE NO:
M767, TAKE ONE CHILD THEN GO STRAIGHT TO JOIN ISILO USHAKA ROAD AND TURN RIGHT AT THE STOP SIGN TURN LEFT TO MM4 THEN TURN LEFT
TO MM32 TURN RIGHT TO MM26 ON LEFT MM27 HOUSE NO.M1671 TAKE ONE CHILD ON THE SAME STREET HOUSE NO: M634 I TAKE TWO CHILDREN
THEN GO STRAIGHT TO RE-JOIN MM26 TURN LEFT TO MM34 AND TURN RIGHT ON MM104 TOWARDS THE CURVE HOUSE NO:M163 I TAKE ONE CHILD
ON THE SAME STREET HOUSE NO.M166 I TAKE ONE CHILD AND TURN RIGHT ON MM104 TOWARDS THE CURVE HOUSE NO:M103 I TAKE ONE CHILD
ON THE SAME STREET HOUSE NO.M166 I TAKE ONE CHILD AND TURN RIGHT TO MM35 HOUSE NO:M194 I TAKE ONE CHILD AND TURN RIGHT TO MM59 HOUSE NO:M195 I TAKE TWO CHILDREN THEN TURN RIGHT TO MM05 HOUSE NO:M764 I TAKE TWO CHILDREN AND TURN RIGHT TO MM86 HOUSE
NO:M1014 I TAKE ONE CHILD AND TURN RIGHT TO JOIN M91 HOUSE NO:M764 I TAKE TWO CHILDREN AND TURN RIGHT TO MM88 HOUSE
NO:M1014 I TAKE ONE CHILD AND TURN RIGHT TO NO MM15 HOUSE NO:R566 I TAKE ONE CHILD AND TURN RIGHT TO
TAKE ONE CHILD THEN TURN LEFT ON NIKOSI NJ NGUBANE ROAD TURN RIGHT TO MIH HOUSE NO:R566 I TAKE ONE CHILD AND TURN RIGHT TO
PRINCE MANGOSUTHU ROAD THEN TURN LEFT ON PRINCE SHINGANA ROAD JUMP THE FIRST STOP SIGN ON THE FOLLOWING STOP SIGN TURN
RIGHT TO INKOSI UBHAMBATHA ROAD THEN GO STRAIGHT I UNTIL I REACH T-JUNCTION AND TURN RIGHT TO MARCONI DRIVE THEN TURN RIGHT
TO UMFOLOZI AVENUE JUMP THE STOP SIGN AT DRAKENSBERG ROAD AND TURN RIGHT TO TURN RIGHT TO MARCONI DRIVE THEN TURN RIGHT
TO HUMFOLOZI AVENUE JUMP THE STOP SIGN AT DRAKENSBERG ROAD AND TURN RIGHT TO THE RIGHT TO HIS RIGHT TO HIS RIGHT TO FIVE CHILDBRIN AT
HOPE HIGH SCHOOL THEN DRIVE STRAIGHT TO RENOSTER AVENUE AT THE STOP SIGN TURN LEFT TO FIKKE MEYER



LGKZNG13-2022-JUN

REGION: ALL

Application Number: APP0141353 1)

Applicant: SO MAKUBO 3) ID NO. 7307065517080 Association: NOT AVAILABLE

Existing Licence Holder: NOT APPLICABLE ID NO. NOT APPLICABLE 5)

Type of application: NEW OPERATING LICENCE 7)

Vehicle Type: MINIBUS

11) Region: AMAJUBA

Gazette Number: LGKZNG13-2022-JUN 2)

Applicant Address: 4) P.O BOX 82048 OSIZWENI 2952

Existing Licence Holder Address: NOT APPLICABLE 6)

Operating Licence Number: NOTAVAILABLE 8)

1 X 15 (SEATED) + 0 (STANDING) 10)

KZPRERC2869844 - SCHOLARS AND THEIR PERSONAL EFFECTS:

NO.1026 BLAAUWBOSCH (OSIZWENI TOWNSHIP) TO NOKUKHANYA PRIMARY SCHOOL

STARTING POINT HOUSE NO.1026 BLAAUWBOSCH (OSIZWENI TOWNSHIP) TURN LEFT DRIVE STRAIGHT, TURN RIGHT, DRIVE STRAIGHT TO HOUSE

NO.4400 BLAAUWBOSCH (OSIZWENI TOWNSHIP) PICK UP ONE (1) CHILD, DRIVE STRAIGHT TURN LEFT, DRIVE STRAIGHT REACH T - JUNCTION, TURN

LEFT, DRIVE STRAIGHT, TURN RIGHT, DRIVE STRAIGHT TO HOUSE NO4410 BLAAUWBOSCH (OSIZWENI TOWNSHIP) PICK UP THREE (3) CHILDREN,

DRIVE STRAIGHT, TURN LEFT DRIVE STRAIGHT TURN LEFT, DRIVE STRAIGHT TO HOUSE NO5011 BLAAUWBOSCH (OSIZWENI TOWNSHIP) I PICK ONE

(1) CHILD, DRIVE STRAIGHT TURN LEFT, DRIVE STRAIGHT TURN RIGHT TO HOUSE NO5310 BLAAUWBOSCH (OSIZWENI TOWNSHIP) PICK UP TWO (2) CHILDREN, DRIVE STRAIGHT TURN RIGHT TO HOUSE NO5310 BLAAUWBOSCH (OSIZWENI TOWNSHIP) PICK UP ONE (1)

CHILD, DRIVE STRAIGHT, TURN LEFT, DRIVE STRAIGHT TO HOUSE NO55310 BLAAUWBOSCH (OSIZWENI TOWNSHIP) PICK UP ONE (1)

CHILD, DRIVE STRAIGHT, TURN LEFT, DRIVE STRAIGHT TO HOUSE NO55310 BLAAUWBOSCH (OSIZWENI TOWNSHIP) PICK UP ONE (1) CHILD, DRIVE

STRAIGHT TURN LEFT TO HOUSE NO.6510 BLAAUWBOSCH (OSIZWENI TOWNSHIP) PICK UP ONE (1) CHILD, DRIVE

STRAIGHT TO PICK UP TWO (2) CHILDREN, DO A U-TURN DRIVE STRAIGHT TURN LEFT TO HOUSE NO.7112 BLAAUWBOSCH (OSIZWENI TOWNSHIP)

PICK UP ONE (1) CHILD, DRIVE STRAIGHT TURN LEFT DRIVE STRAIGHT TO NOKUKHANYA PRIMARY SCHOOL GATE, DRO

OFF ALL LEARNERS THEN DRIVE BACK HOME.

IN THE AFTERNOON LIJES THE SAME ROLITET TO COLLECT ALL LEARNERS AND DROP THEM AT THEIR HOMES

IN THE AFTERNOON I USE THE SAME ROUTE TO COLLECT ALL LEARNERS AND DROP THEM AT THEIR HOMES.



LGKZNG13-2022-JUN

REGION: ALL

1) Application Number: APP0141292

3) Applicant: JS KHANYILE ID NO. 7502115285080 Association: NOT AVAILABLE

5) Existing Licence Holder: NOT APPLICABLE ID NO. NOT APPLICABLE

7) Type of application: NEW OPERATING LICENCE

9) Vehicle Type: OTHER

11) Region: ETHEKWENI AND ILEMBE

2) Gazette Number: LGKZNG13-2022-JUN

4) Applicant Address: 63 STREET 108771 LOT INANDA GLEBE INANDA 4309

6) Existing Licence Holder Address:

8) Operating Licence Number: NOTAVAILABLE

10) 1 X 0 (SEATED)

12.1 KZPRERC2871608 - SCHOLARS AND THEIR PERSONAL EFFECTS:

NO.63 STREET 108771, INANDA GLEBE AREA TO SWANVALE PRIMARY SCHOOL.

THE VEHICLE START AT HOME HOUSE NO63 STREET 108771, INANDA GLEBE AREA WITH3 LEARNERS TURN RIGHT TO 108771 STREET PROCEED

STRAIGHT TURN RIGHT TO 10877 PROCEED STRAIGHT PROCEED AND PICK UP 3 LEARNERS AT HOUSE NO.32 PROCEED STRAIGHT PICK UP 4 LEARNERS AT HOUSE NO.39 PROCEED STRAIGHT TURN RIGHT PROCEED AND PICK UP 4 LEARNERS AT HOUSE NO.45 PROCEED STRAIGHT PICK UP 1 LEARNERS AT HOUSE NO.52 U-TURN TO 107877 PROCEED STRAIGHT PASS INANDA POLICE STATION PROCEED PASS INANDA CASH AND CURRY PROCEED PASS STAR HYPER HARDWARE PROCEED PASS UNDER THE MOON LOUNGE PROCEED STRAIGHT PASS ESIBUSISWENI NAZARETH BAPTIST CHURCH PROCEED STRAIGHT PASS ENGEN MONDLAMO CONVINCE PROCEED STRAIGHT TO JOIN CURNICK NDLOVU HIGHWAY PROCEED STRAIGHT TURN LEFT TO JOIN INDUSTRIAL PARK ROAD PROCEED STRAIGHT PASS THE BED DOCTOR FACTORY SHOP PROCEED TURN LEFT TO JOIN PHOENIX HIGHWAY PROCEED STRAIGHT TURN RIGHT TO JOIN DOCTOR LONGBURY PROCEED TURN LEFT TO JOIN SOUTHVALE AVENUE PROCEED STRAIGHT AND REACH SWANVALE PRIMARY SCHOOL AND DORFO PER ALL LEARNERS.

I THEN PARK THE VEHICLE NEXT TO SCHOOL AND WAIT FOR SCHOOL DEPARTURE. I USE THE SAME ROUTE TO DROP OFF ALL LEARNERS AT THEIR RESPECTIVE HOMES.



LGKZNG13-2022-JUN

REGION: ALL

1) Application Number: APP0141361

Applicant: DJ KHOMO 3) ID NO. 7612255649084 Association: NOT AVAILABLE

Existing Licence Holder: NOT APPLICABLE 5)

ID NO. NOT APPLICABLE

Type of application: NEW OPERATING LICENCE

Vehicle Type: OTHER 9)

11) Region: ETHEKWENI AND ILEMBE

Gazette Number: LGKZNG13-2022-JUN 2)

Applicant Address: 4) A2663 INYONEBOMVU ILLOVU T/SHIP AMANZIMTOTI 4126

Existing Licence Holder Address: 6)

Operating Licence Number: NOTAVAILABLE 8)

10) 1 X 0 (SEATED)

KZPRERC2871559 - SCHOLARS AND THEIR PERSONAL EFFECTS:

NO.A2663 INYONEBOMVU ROAD TO NAIDOOVILLE PRIMARY SCHOOL

THE VEHICLE STARTS AT HOME HOUSE NO.A2663 INYONEBOMVU ROAD TURN LEFT AND PICK UP 3 LEARNERS AT HOUSE NO.A2667 INYONEBOMVU
ROAD PROCEED AT T-JUNCTION TURN LEFT TO JOIN IKHETHELO CRESCENT PROCEED TO HOUSE NO.2157 IKHETHELO CRESCENT AND PICK UP 4
LEARNERS MAKE A U-TURN PROCEED STRAIGHT AT T-JUNCTION TURN RIGHT TO JOIN MFAZI OMNYAMA KHUMALO ROAD PROCEED THEN TURN LEFT
TO JOIN UFASIMBA STREET PROCEED TO HOUSE NO.5715 AND PICK UP 2 LEARNERS PROCEED TO HOUSE NO.5715 UFASIMBA STREET AND PICK UP 2
LEARNERS MAKE A U-TURN PROCEED STRAIGHT AT T-JUNCTION TURN RIGHT TO REJOIN MFAZI OMNYAMA ROAD PROCEED STRAIGHT AT T-JUNCTION TURN RIGHT TO HEN JOIN MFAZI OMNYAMA ROAD PROCEED STRAIGHT AT T-JUNCTION TURN RIGHT TO REJOIN MFAZI OMNYAMA ROAD PROCEED AT JUNCTION TURN RIGHT TO REJOIN MFAZI OMNYAMA ROAD PROCEED AT JUNCTION TURN RIGHT TO REJOIN MFAZI OMNYAMA ROAD PROCEED AT STRAIGHT AT T-JUNCTION TURN LEFT TO JOIN SBU MKHIZE DRIVE PROCEED PASS
MUNSTER MEDICAL CLINIC PROCEED STRAIGHT AT T-JUNCTION TURN LEFT TO JOIN OLD RING ROAD PROCEED PASS THE ROBOTS PROCEED
STRAIGHT TILL I REACH OUTER RING ROAD PROCEED STRAIGHT AT THE ROBOTS TURN RIGHT TO JOIN R'8 PROCEED THEN TURN LEFT TO
NAIDOOVILLE PRIMARY SCHOOL AND DROP OFF ALL LEARNERS.

I RETURN HOME PARK THE VEHICLE AND WAIT FOR SCHOOL DEPARTURES. I USE THE SAME ROUTE TO DROP THEM OFFTHEIR HOME. KZPRERC2871559 - SCHOLARS AND THEIR PERSONAL EFFECTS: 12.1



LGKZNG13-2022-JUN **REGION: ALL**

1) Application Number: APP0141365

Applicant: S MTHEMBU ID NO. 8709055443087 Association: NOT AVAILABLE 3)

Existing Licence Holder: NOT APPLICABLE ID NO. NOT APPLICABLE 5)

Type of application: NEW OPERATING LICENCE

Vehicle Type: METERED TAXI

11) Region: KING CETSHWAYO

2) Gazette Number: LGKZNG13-2022-JUN

Applicant Address: 4) PO BOX 70873 RICHARDS BAY 3900

Existing Licence Holder Address: NOT APPLICABLE 6)

Operating Licence Number: NOTAVAILABLE 8)

1 X 0-8 (SEATED) + 0 (STANDING) 10)

12.1 KZPRERC2870432 - FROM 2 MATSHANA RESERVE, EMPANGENI TO DIFFERENT DESTINATIONS WITHIN 50KM AND RETURN.



LGKZNG13-2022-JUN

REGION: ALL

1) Application Number: APP0141368

Applicant: LB NXUMALO ID NO. 8002105456089 Association: NOT AVAILABLE

Existing Licence Holder: NOT APPLICABLE **ID NO.** NOT APPLICABLE 5)

Type of application: NEW OPERATING LICENCE 7)

Vehicle Type: OTHER

3)

11) Region: ETHEKWENI AND ILEMBE

Gazette Number: LGKZNG13-2022-JUN 2) Applicant Address: 4)

PO BOX 110 UMKOMAAS 4170

Existing Licence Holder Address: NOT APPLICABLE 6)

Operating Licence Number: NOTAVAILABLE 8)

1 X 0 (SEATED) 10)

KZPRERC2871510 - SCHOLARS AND THEIR PERSONAL EFFECTS:
KWA-NXUMALO DLAMBULA ROAD TO SHESHISA PRIMARY SCHOOL
THE VEHICLE STARTS AT HOME KWA-NXUMALO DLAMBULA ROAD TURN LEFT TO GIJIMA ROAD THEN PROCEED STRAIGHT AND TURN LEFT TO GIMA
ROAD PROCEED STRAIGHT AND PICK UP 3 LEARNERS AT MATHETHWA RESIDENCE AND PICK UP 2 LEARNERS AT MPUNGOSE RESIDENCE AND
PROCEED TO PICK UP 3 LEARNERS AT MAPHUMULO RESIDENCE THEN TURN RIGHT PROCEED STRAIGHT AND PICK UP3 LEARNERS AT CELE
RESIDENCE THEN PROCEED STRAIGHT TO PICK UP 4 LEARNERS AT MATHONSI RESIDENCE AND THEN MAKE A U-TURN TO SIDIYA HIGHWAY PROCEEI
STRAIGHT PASS SIDILELE HEIGHT PROCEED STRAIGHT AND REACH SHESHISA PRIMARY SCHOOL AND DROP LEARNERS.
I THEN RETURN HOME AND WAIT FOR SCHOOL DEPARTURE. I USE THE SAME ROUTE TO DROP OFF ALL LEARNERS AT THEIR RESPECTIVE HOMES



LGKZNG13-2022-JUN

	Province of KwaZulu-Natal		REGION: ALL
1)	Application Number: APP0141422	2)	Gazette Number: LGKZNG13-2022-JUN
3)	Applicant: BR MBHELE ID NO. 5302015362085 Association: ZAMUKULUNGISA-NDWEDWE TAXI OWNERS ASS.	4)	Applicant Address: 7 HAZELMERE AREA VERULAM
5)	Existing Licence Holder: NOT APPLICABLE ID NO. NOT APPLICABLE	6)	4339 Existing Licence Holder Address: NOT APPLICABLE
7)	Type of application: NEW OPERATING LICENCE	8)	Operating Licence Number: NOTAVAILABLE
9) 11)	Vehicle Type: MINIBUS Region: GREATER NORTH	10)	1 X 15 (SEATED) + 0 (STANDING)
12.1	2206U222027Q10047630 - VERULAM TO STANGER 5.1. FROM IRELAND STREET TAXI RANK PROCEED TO ROBOTS AT MOSS SHALIMAR ROAD, JOINING CEMETARY ROAD, TURN RIGHT INTO PIOD, TU RIGHT INTO BALCOM STREET AND RANK AT MARKET PLAZA AND RETUR 5.2.FROM IRELAND STREET TAXI RANK PROCEED TOWARDS BP GARAGE 5.1.5.3.FROM IRELAND STREET TAXI RANK PROCEED STRAIGHT TOWARD R74, TURN LEFT INTO KING GEORGE ROAD, TURN LEFT KMARKET PLAZ.	IRN LEFT R IN VIA THE I E, TURN RIC DS BP GAR	102, TURN LEFT INTO CHIEF ALBERT LUTHULI STREET, TURN SAME AS ABOVE BHT INTO INANDA ROAD, TURN RIGHT RIO2, FROM RIO2 SAME AS AGE, JOINING OLD MIAN ROAD (M27), TURN LEFT N2, TURN LEFT
12.2	2206U22202H100047629 - VERULAM TO TONGAAT FROM IRELAND STREET TAXI RANK PROCEED TO ROBOT AT MOSSS STF SHALIMAR BECOMING CEMETARY ROAD, TURN RIGHT INTO P100, TURN I TONGAAT TAXI RANK AND RETURN VIA THE SAME ROUTE. FROM IRELAND TAXI RANK PROCEED STRAIGHT UP TO BP GARAGE, TUF PROCEED TO TONGAAT, LEFT INTO MARKET LANE TO TONGAAT TAXI RA	LEFT INTO I RN RIGHT IN	R102, PROCEED TO TONGAAT, TURN LEFT TO MARKET LANE TO NTO INANDA ROAD, AT THE ROBOT, TURN RIGHT INTO 1802 AND
12.3	2206U22206RK00047646 - VERULAM TO PINETOWN FROM IRELAND STREET TAXI RANK PROCEED STRAIGHT UP TO BP GAR/ LEFT N2 SOUTHBOUND, LEFT INTO INANDA ROAD / UMGENI ROAD, OFF-F ROAD (M19), TURN RIGHT INTO OLD MAIN ROAD, TURN LEFT INTO ANDER SAME ROUTE.	AGE, TURN RAMP, STRA	RIGHT INTO INANDA ROAD, TURN LEFT R 02, JOINING M41, TURN AIGHT INTO UMGENI SERVICE ROAD, TURN RIGHT INTO UMGENI
12.4	2206U22206U200047626 - VERULAM TO CANELANDS FROM IRELAND STREET TAXI RANK, PROCEED TO ROBOT AT MOSS STR INTO SHALIMAR ROAD, TURN LEFT INTO CEMETARY ROAD, LEFT P100, LE ROAD, LEFT INTO NYALA ROAD, RIGHT INTO LARSON ROAD, BECOMING AROUND, AND BACK TO P100 AND RETURN TO VERULAM TAXI RANK ON OR FROM IRELAND STREET TAXI RANK PROCEED TO BP GARAGE, TURN RIG P100, TURN LEFT INTO NEW GLASGLOW ROAD BECOMING LARSON ROAD RIGHT INTO LARSON ROAD BECOMING NEW GLASGLOW ROAD, TURN LE PARK ROAD BACK TO P100 AND RETURN TO VERULAM TAXI RANK ON TH	EFT NEW G NEW GLAS THE SAME GHT INTO IN D, TURN LE EFT P100, TI	LASGLOW ROAD BECOMING LARSON ROAD, LEFT INTO DUIKER GLOW ROAD, LEFT P100, LEFT INTO STATION PARK ROAD, TURN ROUTE. NANDA ROAD, AT ROBOT TURN RIGHT INTO R02, TURN LEFT INTO EFT INTO DUIKER ROAD, TURN LEFT INTO NYALA ROAD, TURN URN LEFT INTO PARK STATION ROAD, TURN AROUND ON STATION URN AROUND ON STATION
12.5	2206U22206U200047627 - VERULAM - NDWEDWE MISSION		
	FROM IRELAND STREET TAXI RANK PROCEED TO ROBOT, TURN RIGHT II ROAD, TURN LEFT AT CEMETARY ROAD, TURN LEFT AT 1900, PASS CANE LEFT D1514, TURN AROUND AT D1570 AND RETURN TO VERLAM ON THE SOOR FROM IRELAND STREET TAXI RANK PROCEED TOWARDS BP GARAGE, TI PASS CANELANDS, COTTONLANDS, NDWEDWE COURT, NDWEDWE TAXI VERULAM TAXI RANK ON THE SAME ROUTE.	LANDS, CO SAME ROU URN RIGHT	OTTONLANDS, NDWEDWE COURT, NDWEDWE TAXI RANK, TURN TE. INTO INANDA ROAD, TURN RIGHT INTO FI02, TURN LEFT AT P100,
12.6	2206U22206U200047633 - VERULAM TO MORELAND FROM IRELAND STREET TAXI RANK PROCEED TO ROBOT AT MOSS STRE SHALIMAR ROAD JOINING CEMETARY ROAD, TURN RIGHT P100, STRAIGH TURN AROUND AT 0575 AND RETURN TO VERULAM TAXI RANK ON THE S FROM IRELAND STREET TAXI RANK PROCEED STRAIGHT TO BP GARAGE WICK STREET (P99), PASSING BARRS FLAT, UMDLOTI SCHOOL, TURN AR	HT TO JOIN SAME ROUT E, TURN RIG	WICK STREET (P99), PASSING BARRS FLAT, UMDLOTI SCHOOL, E. SHIT INTO INANDA ROAD, TURN RIGHT INTO R 02, TURN RIGHT INTO
12.7	2206U22206U200047635 - VERULAM TO COTTONLANDS FROM IRELAND STREET TAXI RANK PROCEED TO THE ROBOT AT MOSS : INTO SHALIMAR ROAD, TURN LEFT INTO CEMETARY ROAD, TURN LEFT F ROUTEFROM IRELAND STREET TAXI RANK PROCEED STRAIGHT TO BP G P100, TURN LEFT L368 AND RETURN TO VERULAM TAXI RANK ON THE SA	100, TURN BARAGE, TU	LEFT L368 AND RETURN TO VERULAM TAXI RANK ON THE SAME JRN RIGHT INTO INANDA ROAD, TURN RIGHT F102, TURN LEFT
12.8	2206U22206U200047638 - VERULAM - RIVERVIEW FROM IRELAND STREET TAXI RANK PROCEED TO ROBOT AT MOSS STRE JOINING MISSION ROAD, PASS UMHLOTI HEIGHTS, MISSION ROAD BECO MOSS STREET, TURN LEFT INTO IRELAND STREET AND RANK AT THE VE	MING ESTU	JARY DRIVE, TURN LEFT INTO RUSSOM STREET, TURN LEFT INTO
12.9	2206U22206U200047639 - VERULAM TO NDWEDWE / INTAPHUKA / SMAMA FROM IRELAND STREET TAXI RANK PROCEED TO ROBOT AT MOSS STRE SHALIMAR ROAD, TURN LEFT INTO CEMETARY ROAD, TURN LEFT P100, T JOIN D1515, TURN RIGHT INTO P713, TURN LEFT P100, TURN AROUND AT INTO CEMETARY ROAD, JOINING SHALIMAR ROAD, TURN LEFT INTO MOSTAXI RANK. FROM IRELAND STREET TAXI RANK PROCEED STRAIGHT UP TO BP GAR/TURN LEFT EITHER AT D1601, D1574, ANOTHER LEFT AT D1600 AND D1600 RANK ON P100, PROCEED ON P100 AND TURN RIGHT R102, TURN LEFT IN AT THE VERULAM TAXI RANK.	EET, TURN TURN LEFT THE NDWE SS STREET AGE, TURN D TO JOIN D	EITHER AT D1601, D1574 (ANOTHER LEFT AT D1600) AND D1600 TO EDWE TAXI RANK ON P100, PROCEED ON P100 AND TURN RIGHT , TURN LEFT INTO IRELAND STREET AND RANK AT THE VERULAM RIGHT INTO INANDA ROAD, TURN RIGHT P102, TURN LEFT P100, D1515, TURN RIGHT P713, TURN AROUND AT THE NDWEDWE TAXI
12.10	2206U22206U20047642 - VERULAM TO UMFOLOSI FROM IRELAND STREET TAXI RANK, PROCEED TO ROBOT AT MOSS STR RUSSOM STREET, TURN RIGHT INTO TODD STREET, BECOMING FIB, TUR NEAR UMDLOTI RIVER BRIDGE, TURN AROUND AT THE SETTLEMENT ANI STREET TAXI RANK, PROCEED STRAIGHT, TURN RIGHT INTO TODD STRE SETTLEMENT, ACCESS (NEAR MDLOTI RIVER BRIDGE), TURN AROUND A' ROUTE.	RN RIGHT P D RETURN EET, BECOM	521, TURN LEFT INTO UMFOLOSI SETTLEMENT, ACCESS ROAD TO VERLAM TAXI RANK ON THE SAME ROUTE. FROM IRELAND MING 198, TURN RIGHT P521, TURN LEFT INTO UMFOLOSI



LGKZNG13-2022-JUN

REGION: ALL

12.11

2206U22206U200047643 - VERULAM TO EMONA
FROM IRELAND STREET TAXI RANK, PROCEED TO ROBOT AT MOSS STREET, TURN RIGHT INTO MOSS STREET, AT FOURWAY STOP, TURN RIGHT AT
SHALIMAR ROAD, TURN LEFT AT CEMETARY ROAD, TURN LEFT AT #00, TURN RIGHT D1653, TURN LEFT D865, TURN AROUND AT D864 AND RETURN
TO VERULAM TAXI RANK ON THE SAME ROUTE. FROM IRELAND STREET TAXI RANK, PROCEED STRAIGHT UP TO BP GARAGE, TURN RIGHT INTO
INANDA ROAD, TURN RIGHT R102, TURN LEFT AT P100, TURN RIGHT D1653, TURN LEFT D865, TURN AROUND AT D864 AND RETURN TO VERULAM TAXI
RANK ON THE SAME ROUTE.

12.12 2206U22206U800047640 - NDWEDWE TO UMHLANGA ROCKS

1220BU2222BUB000047640 - NDWEDWE TO UMHLANGA ROCKS
FROM NDWEDWE TAXI RANK PROCEED STRAIGHT ON P100, PASSING MAVELA, COTTONLANDS, CANELANDS, TURN RIGHT CEMETARY ROAD, JOINING
SHALIMAR ROAD, TURN LEFT INTO MOSS STREET, TURN RIGHT INTO IRELAND STREET, JOINING OLD MAIN ROAD (M27), TURN RIGHT N2, TURN LEFT
M41, TURN LEFT AT UMHLANGA ROCKS DRIVE, TURN LEFT AT RIDGE ROAD, INTO UMHLANGA ROCKS TAXI RANK AND RETURN VIA THE SAME ROUTE.
FROM NDWEDWE TAXI RANK PROCEED STRAIGHT ON P100, PASSING MAVELA, OCTTONLANDS, CANELANDS, TURN RIGHT RIO2, JOINING M41, TURN
LEFT AT UMHLANGA ROCKS DRIVE, TURN LEFT AT RIDGE ROAD INTO UMHLANGA ROCKS TAXI RANK AND RETURN VIA THE SAME ROUTE.

2206U2239QWS00047632 - VERULAM TO HAZELMERE
FROM IRELAND STREET TAXI RANK PROCEED TO ROBOT AT MOSS STREET, TURN RIGHT INTO MOSS STREET, AT FOURWAY STOP, TURN RIGHT INTO
SHALIMAR ROAD, TURN LEFT INTO CEMETARY ROAD, TURN LEFT INTO PI00, TURN LEFT INTO NEW GLASGOW ROAD BECOMING LARSON ROAD
(P530), JOINING P239, TURN AROUND AT THE DAM'S GATE AND RETURN TO VERULAM TAXI RANK ON THE SAME ROUTE.OR
FROM IRELAND STREET TAXI RANK PROCEED TO BP GARAGE, TURN RIGHT INTO INANDA ROAD, AT THE ROBOT TURN RIGHT INTO R02, TURN LEFT
INTO P100, TURN LEFT INTO NEW GLASGOW ROAD BECOMING LARSON ROAD (P530), JOINING P239, TURN AROUND AT THE DAM'S GATE AND RETURN
TO VERULAM TAXI RANK ON THE SAME ROUTE. 12.13



LGKZNG13-2022-JUN

REGION: ALL

Application Number: APP0141423 1) Applicant: M MANKANKU 3) ID NO. 8905135643080

Association: M.N.R (UMLAZI WEST) TAXI ASSOCIATION

Existing Licence Holder: TL NKOSI 5)

ID NO. 6507290147089

Gazette Number: LGKZNG13-2022-JUN 2)

Applicant Address: 4) UMLAZI

4066

Existing Licence Holder Address: 6) D 809 UMLAZI HAMBAKAHLE MKHONTO

P O UMLAZI T/SHIP DURBAN KWA-ZULU NATAL 4066

8) Operating Licence Number: LGKZN1203000959

10) 1 X 15 (SEATED) + 0 (STANDING)

Type of application: RENEWAL AND NORMAL TRANSFER

9) Vehicle Type: MINIBUS Region: NINGIZMU 2 11)

12.1 2202IR2202IR00049518 - CHARTER SERVICE FROM APPROVED TAXI RANK IN UMLAZI (M.N.R. UMLAZI WEST) TO POINTS WITHIN THE PROVINCE OF KWAZULU-NATAL ONLY. NO PICKING UP OR SETTING DOWN OF PASSENGERS EN ROUTE.

12.2 220BG92206LS00192412 - CORNER OF NGQWELE ROAD AND UKHOZI ROAD UMLAZI STATION? DURBAN (ALTERNATIVE)

FROM THE CORNER OF NGWELE ROAD AND UKHOZI ROAD (UMLAZI STATION) ALONG NGQWELE ROAD LEFT INTO MANGOSUTHU HIGHWAY RIGHTR INTO ROAD 1403, INTO ROAD 1203, RIGHT INTO ROAD NO 1204 AND PROCEED TO EZINDONGENI OFF LOAD AND LOAD LEFT INTO MANGOSUTHU HIGHWAY INTO MANTO WEST STREET RIGHT INTO TO POINT ROAD, RIGHT INTO ASPY TERROEC, RIGHT INTO SHEPTONE STREET, LEFT INTO PINE STREET TO PINE STREET OR UNIVERSITY AVENUE TAXI RANK, LOAD AND RETURN IN REVERSE.

12.3 220BG9220BGB00192413 - CORNER OF NQWELE ROAD AND UKHOZI ROAD UMLAZI STATION - DALTON ROAD TAXI RANK.

FROM THE CORNER OF NGWELE ROAD AND UKHOZI ROAD (UMLAZI STATION) ALONG NGGWELE ROAD LEFT INTO MANGOSUTHU HIGHWAY, RIGHT INOT ROAD 1204, LEFT INTO ROAD 1203, INTO ROAD 1403, LEFT INTO PHILA NDWANDWE ROAD, LEFT INTO MANGOSUTHU HIGHWAY AND PROCEED TO EZINDONGENI OFF LOAD AND LOAD, LEFT INTO MANGOSUTHU HIGHWAY INTO M(SOUTHERN FREEWAY) LEFT INTO EDWIN SWALES OFF RAMP, INTO SOUTH COAST ROAD INTO EDWIN SWALES VC DRIVE, INTO UMBILO ROAD, GALE STREET, MORE ROAD, RIGHT INTO SYNEY ROAD/WILLIAMS ROAD TO DALTON TAXI RANK ALTERNATIVELY SOUTH COAST ROAD, WISLEY ROAD, MAYDON ROAD, LEFT INTO MOORE ROAD INTO WILLAMS ROAD/SYDNEY ROAD TO DALTON TAXI RANK, LOAD AND RETURN IN REVERSE.

12.4 220BG92202JH00192415 - CORNER OF NOWELE ROAD AND UKHOZI ROAD UMLAZI STATION - CLAIRWOOD.

FROM THE CORNER OF NGWELE ROAD AND UKHOZI ROAD (UMLAZI STATION) ALONG NGQWELE ROAD INTO ROAD1103, RIGHT INTO SIMELANE ROAD INTO MUGABE ROAD, RIGHT INTO SOUTH SPINAL ROAD PROCEED TO UMLAZI CC.

RETURN ALONG SOUTH SPINAL BOAD, LEFT INTO MUGABE ROAD INTO SIMELANE ROAD, RIGHT INTO ROAD NO 1103, LEFT INTO ROAD NO 1103, LEFT INTO ROAD 1204 AND PROCEED TO EZINDONGENI OFF LOAD AND LOAD. INTO MANGOSUTHU HIGHWAY, LEFT INTO OLD SOUTH COAST ROAD, LEFT INTO HOLD WAS AND THE COAST ROAD, LEFT INTO PROBLEBURY ROAD, RIGHT INTO LEICHESTER ROAD, LEFT INTO KENYON HOWDEN ROAD, RIGHT IONTO MONCLAIR ROAD, RIGHT INTO WOOD ROAD, INTO ROLAND CHAMPAN DRIVE, RETURN IN REVERSE.

12.5 220BG9220BGC00192418 - CORNER OF NGQWELE ROAD AND UKHOZI ROAD UMLAZI STATION - BLUFF.

FROM THE CORNER OF NGWELE ROAD AND UKHOZI ROAD (UMLAZI STATION) ALONG NGGWELE ROAD LEFT INTO MANGOSUTHU HIGHWAY,LEFT INTO ROAD NO 403 RIGHT INTO VENI YENI ROAD, RIGHT INTO SOLOMON MAHLANGU ROAD, LEFT INTO MANGOSUTHU HIGHWAY, MANGOSUTHU HIGHWAY M4(SOUTHERN FREEWAY), HIMALAYS OFF RAMP INTO SERVICES ROAD RIGHT INTO DURANTA ROAD, LEFT INTO TARA ROAD, INTO GRA'S INN ROAD AND PROCEED RIGHT INTO TARA ROAD INTO WESLEY ROAD, LEFT INTO BLUFF ROAD (M6), AND PROCEED TO SOUTH COAST ROAD, LEFT INTO SOUTH COAST ROAD RIGHT INTO MANGOSUTHU HIGHWAY AND PROCEED TO THE STARING POINT AS PER FORWARD ROUTE IN REVERSE.CONDITION: NO PICKING UP OF PASSENGERS ALONG THE ROUTE OTHER THEN THOSE DESTINED FOR UMLAZI.

12.6 220BG92202.IB00192419 - CORNER OF NOWELE BOAD AND UKHOZI BOAD UMI AZI STATION-JACOBS

FROM THE CORNER OF NGWELE ROAD AND UKHOZI ROAD (UMLAZI STATION) ALONG NGQWELE ROAD LEFT INTO ROAD NO804, INTO ZIHLAHLA ROAD, RIGHT INTO UKHOZI ROAD, LEFT INTO MANGOSUTHU HIGHWAY AND PROCEED TO CORNER OF ROAD NO1202 AND MANGOSUTHU HIGHWAY (EZINDONGEN) OFFLOAD AND LOAD, INTO MANGOSUTHU HIGHWAY, MISOUTHERN FREEWAY), HIMALAYAS ROAD OFF RAMP, RIGHT INTO DURANTA ROAD, LEFT INTO LANSDOWNE ROAD, RIGHT INTO LERWICK ROAD, LEFT INTO CHAMBERLAIN ROAD, LEFT INTO BLUFF ROAD, LEFT INTO SOUTH

COAST ROAD AND RETURN ALONG THE SAME ROUTE.

11.B. JACOBS VIA WEMA: MANGOSUTHU HIGHWAY, SOUTH COASTS ROAD, RIGHT INTO HIMALAYAS ROAD AND CONTINUE AS PER ROUTE (A) ABOVE.

12.7 220BG92206RK00192420 - CORNER OF NOWELE ROAD AND UKHOZI ROAD UMLAZI STATION-PINETOWN

FROM THE CORNER OF NGWELE ROAD AND UKHOZI ROAD (UMLAZI STATION) ALONG UKHOZI ROAD, LEFT INTO MAGOSUTHU HIGHWAY AND PROCEED TO CORNER OF ROAD 1202 AND MANGOSUTHU HIGHWAY(EZINDONGENI) OFF LOAD AND LOAD, MANGOSUTHU HIGHWAY, MERREWAY, NE (WESTERN FREEWAY), M13, LEFT INTO EDEN ROAD, OFF RAMP, RIGHT INTO STAPLETON ROAD, LEFT INTO OLD MAIN ROAD, RIGHT INTO ESCOM ROAD, LEFT INTO SHEPSTONE ROAD, RIGHT INTO CROMPTON ROAD, RIGHT INTO HILL STREET AND PROCEED TO TAXI RANK AND RETURN ALONG THE SAME ROUTE IN REVERSE

220BG92206L700192421 - CORNER OF NOWELE ROAD AND UKHOZI ROAD UMLAZI STATION. SPRINGFIELD PARK

FROM THE CORNER OF NGWELE ROAD AND UKHOZI ROAD (UMLAZI STATION) ALONG NGQWELE ROAD, RIGHT INTO MANGOSUTHU HIGHWAY, LEFT INTO JOSIAH DLAMINI ROAD, INTO ROAD 1102, LEFT INTO ROAD 1103, RIGHT INTO MANGOSUTHU HIGHWAY AND PROCEED TO EZINDONGENI, OFFLOAD AND LOAD PROCEED FROM MANGOSUTHU HIGHWAY INTO ANS ALONG W. RIGHT INTO INANDA ROAD (M21) TO SPRINGFIELD INDUSTERIAL AREA, DROPPING OFF PASSENGERS AND PICKING UP AT DESIGNATED TAXI STOPS AND TURN LEFT INTO SEACOW LAKE ROAD AND RETURN ALONG SEACOW LAKE TO INANDA ROAD (M21) AT ROCHDALE PARK INTERSECTION TURN RIGHT INTO INANDA ROAD, LEFT ONTO M AND RETURN TO UMLAZI ALONG THE SAME ROUTE IN REVERSE.
CONDITIONS: NO PASSENGER MAY BE PICKED UP AT SPRINGFIELD PARK OR ALONG INANDA ROAD AND SEACOW LAKE ROAD OTHER THAN THOSE



LGKZNG13-2022-JUN

REGION: ALL

12.9	220BG92206RK00192422 - CORNER OF NGQWELE ROAD AND UKHOZI ROAD UMLAZI STATION - ALTERNATIVE PINETOWN.
	FROM CORNER OF NGQWELE ROAD ND UKHOZI ROAD (UMLAZI STATION) ALONG UKHOZI ROADRIGHT INTO MANGOSUTHU HIGHWAY, LEFT INTO JASIAH DLAMINI ROAD, RIGHT INTO MPEVU ROAD, LEFT INTO ROAD 108075 AND RETURN, LEFT INTO MPEVU ROAD, LEFT INTO SOQALABA AVENUE INTO SINQANDU ROAD AND RETURN ALONG ISINQANDU ROAD INTO SOQALABA AVENUE, RIGHT INTO MPEVU ROAD, RIGHT INTO ROAD1002, LEFT INTO ROAD 1103, RIGHT INTO MANGOSUTHU HIGHWAY AND PROCEED TO EZINDONGENI, OFFLOAD AND LOAD, NO FREEWAY, NO (WESTERN FREEWAY), M13, LEFT EDEN ROAD OFF RAMP, RIGHT INTO STAPLETON ROAD, LEFT INTO OLD MAIN ROAD, LEFT INTO CROMPTON STREET, RIGHT INTO HILL STREET AND PROCEED TO THE TAXI RANK AND RETURN ALONG THE SAME ROUTE IN REVERSE.
12.10	220BG92206R400192423 - CORNER OF NGQWELE ROAD AND UKHOZI ROAD UMLAZI STATION - WESTMEAD (PINETOWN).
	FROM THE CORNER OF NGWELE ROAD AND UKHOZI ROAD (UMLAZI STATION) ALONG NGQWELE ROAD INTO ROAD1103, LEFT INTO ROAD 1024 AND PROCEED TO EZINDONGENI OFFLOAD AND LOAD. № FREEWAY, № (WESTERN FREEWAY), RIGHT INTO RICHMOND ROAD, LEFT INTO WESTMEAD ROAD, RIGHT INTO ALBERT ROAD, LEFT INTO ALEXANDRA ROAD, LEFT INTO TRAFFORD ROAD, RIGHT INTO GILLITS ROAD, LEFT INTO RICHMOND ROAD, NITO OLD MAIN ROAD, RIGHT INTO CROMPTON STREET, RIGHT INTO HILL STREET AND PROCEED TO TAXI RANK AND PROCEED TO TAXI RANK AND RETURN ALONG THE SAME ROUTE IN REVERSE
12.11	220BG9220BG500192407 - CORNER OF NGQWELE ROAD AND UKHOZI ROAD UMLAZI STATION - EMAWELENI.
	FROM CORNER OF NGQWELE ROAD AND UKHOZI ROAD (UMLAZI STATION) ALONG NGQWELE ROAD LEFT INTO ROAD804 INTO ZIHLAHLA ROAD RIGHT INTO UKHOZI ROAD LEFT INTO MANGOSUTHU HIGHWAY AND PROCEED TO CORNER OF ROAD1202 AND MANGOSUTHU HIGHWAY (EZINDONGENI) OFF LOAD AND LOAD TURN LEFT INTO ROAD NO 2003 AND PROCEED TO EMAWELENI AND RETURN TO UMLAZI STATION ALONG OF THE ROUTES BELOW.
12.12	220BG9220BGA00192408 - CORNER OF NQWELE ROAD AND UKHOZI ROAD UMLAZI STATION - EMSHIYENI HOSPITAL.
	FROM THE CORNER OF NGWELE ROAD AND UKHOZI ROAD (UMLAZI STATION) ALONG UKHOZI ROAD TURN LEFT INTO MANGOSUTHU HIGHWAY AND PROCEED TO CORNER OF ROAD NO 1202 AND MANGOSUTHU HIGHWAY (EZINDONGENI) OFF LOAD AND LOADTURN LEFT INTO THE ROAD LEADING TO MSHIYENI HOSPITAL DROPPING OFF AND PICKING UP PASSENGERS AND RETURN TO UMLAZI STATION ALONG ANY OF THE ROUTE BELOW.
12.13	220BG9220BG600192409 - CORNER OF NGQWELE ROAD AND UKHOZI ROAD UMLAZI STATION - EZIMBUZINI.
	FROM THE CORNER OF NGWELE ROAD AND UKHOZI ROAD (UMLAZI STATION) ALONG NGQWELE ROAD RIGHT INTO MANGOSUTHU HIGHWAY LEFT INTO JOSAIH DLAMINI ROAD, INTO ROAD NO 1102 LEFT INTO ROAD NO 1103 RIGHT INTO MANGOSUTHU HIGHWAY AND PROCEED TO EZINDONGENI OFF LOAD AND LOAD TURN RIGHT INTO VENI YENI ROAD INTO ROAD NO 12 INTO COLD SOUTH COAST ROAD TO REUNION STATION TO DROP OFF PASSENGERS AND RETURN ALONG OLD SOUTH COAST ROAD INTO ROAD NO 12 INTO ROAD PROCEED TO EZIMBUZINI TAXI RANK.
12.14	220BG921004R00192410 - CORNER OF NQWELE ROAD AND UKHOZI ROAD UMLAZI STATION - DURBAN (PINE STREET TAXI RANK).
	FROM THE CORNER OF NGWELE ROAD AND UKHOZI ROAD (UMLAZI STATION) ALONG UKHOZI ROAD RIGHT INTO MANGOSUTHU HIGHWAY LEFT INTO JOSIAH DLAMINI ROAD RIGHT INTO MPEVU ROAD LEFT INTO ROAD NO 108075 AND RETURN LEFT TO MPEVU ROAD LEFT INTO SOQALABA AVENUE INTO SIQANDU ROAD AND RETURN ALONG SINQANDU INTO SOQALABA AVENUE RIGHT INTO MPEVU ROAD RIGHT INTO ROAD NO1002 LEFT INTO ROAD 1103 RIGHT INTO MANGOSUTHU HIGHWAY AND PROCEED TO EZINDONDENI OFF LOAD AND LOAD TURN INTO THE MERIGHT INTO WEST STREET, FIELD STREET TO PINE TAXI RANK.
12.15	220BG921004R00192411 - CORNER OF NGQWELE ROAD AND UKHOZI ROAD UMLAZI STATION - DURBAN (UNIVERSITY AVENUE TAXI RANK)
	FROM THE CORNER OF NGWELE ROAD AND UKHOZI ROAD (UMLAZI STATION) ALONG NGQWELE ROAD LEFT INTO ROAD NO1204 AND PROCEED TO EZINDONGENI OFFLOAD AND LOAD TURN INTO M4 LEFT INTO MOORE ROAD WARWICK AVENUE, ALICE STREET RIGHT INTO GREY STREET, PINE STREET, RUSSEL ROAD, LOPOLD ROAD, MARKET, SERVICE ROAD, UNIVERSITY AVENUE TAXI RANK.
12.16	220BG9239BJZ00192416 - CORNER OF NQWELE ROAD AND UKHOZI ROAD UMLAZI STATION - SOUTH COAST ROAD
	FROM THE CORNER OF NGWELE ROAD AND UKHOZI ROAD (UMLAZI STATION) ALONG NGQWELE ROAD INTO ROAD1103,RIGHT INTO MABHUDA ROAD, LEFT INTO MOANGALA ROAD, RIGHT INTO MAPHUTHA ROAD AND RETURN ALONG MAPHUTHA ROAD, LEFT INTO MOANGALA ROAD, RIGHT INTO MAPHUTHA ROAD AND RETURN ALONG NAPHUTHA ROAD ROAD, RIGHT INTO MABHUDA ROAD, RIGHT INTO ROAD NO1103, LEFT INTO ROAD NO 1204 AND PROCEED TO EZINDONGENI OFFLOAD AND LOAD INTO MANGOSUTHU HIGHWAY, OLD SOUTH COAST ROAD, SOUTH COAST ROAD, RIGHT INTO SIRDAR ROAD AND RETURN ALONG SOUTH COAST ROAD, RIGHT INTO MANGOSUTHU HIGHWAY TO UMLAZI,RETURN IN REVERSE. RESTRICTION: NO PICKING UP OF PASSENGERS WITHIN THE MONTCLAIR AREA FROM ENTERING PENDLEBURY ROAD UNTIL REACHING SOUTH
	COAST ROAD.



LGKZNG13-2022-JUN

REGION: ALL

Application Number: APP0141429 1)

Applicant: SB NTULI 3) ID NO 6405260612085

Association: AMANGWE-BHEKUZULU TAXI ASSOCIATION

Existing Licence Holder: NOT APPLICABLE 5)

ID NO. NOT APPLICABLE

Type of application: NEW OPERATING LICENCE

Vehicle Type: MINIBUS 9)

11) Region: UTHUKELA

Gazette Number: LGKZNG13-2022-JUN 2)

Applicant Address: 4) PO. BOX 8027 CUMBERWOOD KWAZULU-NATAL 3235

Existing Licence Holder Address: 6)

Operating Licence Number: LGKZN0303000248 8)

1 X 15 (SEATED) + 0 (STANDING) 10)

12.1 2001A12202EN10053929 - LOSKOP - ESTCOURT 2001A12202EN10053929 - LOSKOP - ESTCOUHT
FROM AMANGWE TAXI RANK, LOSKOP ROAD P10 VIA VOVAY ROAD AI308, GONGO ROADA1307, EMANGWENI ROAD L468, NKOMOKAZINI ROAD D1252.
MOTEL A1310 NKOMAKAZINI VIA BLOSE D1252, MJWAELI & MOYENI D214, DLANGALAIA STORE, CHOTHWANE PRIMARY SCHOOL, MDUNTSHINI,
BONKUHLE HIGH SCHOOL, BATA CO GO TO KWAMDAKANE, LINDOKUHLE STORE, JAFTA STORE, MAYISELA BOTTLE STORE GO TO PO
TOBROOMCLIFFE TO ALEXANDR STREET INTO TAXI RANK, FROM ESTCOURT TOWN PICK UP AT TAXI RANK, ALEXANDRA STREET, JOIN 70 TO
MAYISEIA BOTTLE STORE OFF LOADING AND PICKING UP AT JAFTA STORE, LINDOKUHLE, BATA CO, JOINP14 MOYENI, BONOKUHLE, MJWAYELI,
DLANGALALA STORE, CHOTHWANE PRIMARY SCHOOL TO AMANGWE TAXI RANK

12.2 2202EN2202EN00053909 - LOSKOP TO EMMAUS

FROM AMANGWE TRIBAL COURT (TAXI RANK), TAKE LEFT TO RO, LOADING AND OFFLOADING PASSENGERS, PROCEED STRAIGHT UNTIL TAKE LEFT TO EMMAUS HOSPITAL, OFFLOADING ONLY, TAKE RIGHT TO EMMAUS TAXI RANK, OFFLOADING, LOADING PASSENGERS AND RETURN, FROM EMMAUS TAKE P1752, TURN RIGHT TO P10, STRAIGHT TO AMANGWE TRIBAL COURT TAXI RANK.

12.3 2001A12202EN10053928 - LOSKOP TO DRAKENSBURG SUN

FROM APPROVED TAXI RANK IN TRIBAL COURT TURN LEFT TO JOIN D28, TURN RIGHT TO CHURIC, SAVEMORE, BONKHULE HIGH SCHOOL, MJUREYELI PRIMARY SCHOOL, BHENGU STORE AND TURN LEFT TO JOIN 1600, LOADING AND OFF LOADING AT NESS HOTEL, CHAMPAGNE SPORT, TURN RIGHT TO JOIN SOUTHERN SUN ROAD.

12.4 2202EN2202EN00053917 - NGONYAMENI TO ESTCOURT

> FROM NGONYAMENI TAKE D1252, TURN LEFT TO VOVAYI ROAD, LOADING PASSENGERS AT KWAMTHEMBU STORE, MNGUNI STORE, PASS MAYISELA BOTTLE STORE, TURN RIGHT TO P10, OFFLOADING PASSENGERS, PASS BATA SHOE COMPANY, LINDOKUHLE STORE, JAFTER STORE, ROSEDALE, DRYCOTT, TENSION, MORLEGH, JOIN BROOMCLIFF ROAD TO ALEXANDRA STREET TOWARDS TAXI RANK, OFFLOADING, LOADING PASSENGERS AND RETURN ALL OF THE SAME POLITE. RETURN ALONG THE SAME ROUTE.

12.5 2001A12202EN10053912 - DRYCOTT TO ESTCOURT

> FROM DRYCOTT TAKE P28, KWA NATHAM, TURN RIGHT D75 COTINA, PICK UP PASSENGERS AND OFF LOADING PASSENGERS AT TATAZELA HIGH FROM DRYCOTT TAKE P28, KWA NATHAM, TURN RIGHT D/5 COTINA, PICK UP PASSENGERS AND OFF LOADING PASSENGERS AT TATAZELA HIGH SCHOOL, CLINIC, TURN RIGHT JOIN P28, SKHAKHANE STORE, BHEKUZULU PRIMARP SCHOOL, JOIN LOMODE ROAD 1384/5, PICK UP PASSENGERS AT KWAMKHWANAZI STORE, NEW CANAAN SCHOOL, PASS ROSEDALE, TURN LEFT JOIN P10, PICK UP AT DRYCOTT STORE, EMKHUNJINI AND TENSION, TURN RIGHT TO MAHLUBI HIGH SCHOOL, LOADING AND OFF-LOADING PASSENGERS, TURN BACK TO P10, TURN RIGHT TO JOIN BHONDWE EPHANGWENI AND BACK JOIN P10, AGAIN LOADING AT ENNERSDALE, TURN RIGHT TO SATABANE STORE, LOADING AND OFF-LOADING PASSENGERS, TURN TO P10, MOORLEIGH, JOIN BROOMCLIFF ROAD, TONGAAT MASONITE, TURN RIGHT, JOIN ALEXANDRA STREET, TURN RIGHT TO HARDING STREET TO ESTCOURT HOSPITAL, TURN TO ESTCOURT TAXI RANK, PICK UP PASSENGERS AND LOADING PASSENGERS.

FROM ESTCOURT TAXI RANK TURN LEFT TO ALEXANDRA STREET, JOIN BROOMCLIFFE ROAD, TURN RIGHT TO JOIN 170, NO PICKING UP PASSENEGSR AT MOERIGH, TENSION, DRYCOTT (CONDITIONS TO APPLY)

12.6 2001A12202ER10053911 - LOSKOP TO BERGVILLE

> FROM AMANGWE TRIBAL COURT (TAXI RANK). TAKE LEFT JOIN PIO. LOADING AND TURN RIGHT TO P600. STRAIGHT PASS WINTERTON. NO LOADING PASSENGERS, STRAIGHT TO BERGVILLE TAXI RANK, OFFLOADING PASSENGERS.

FROM BERGVILLE. NO LOADING PASSENGERS. TAKE SPRINGFIELD ROAD TO WINTERTON, BACK TO 6500, TURN LEFT TO P10 BACK TO AMANGWE TRIBAL COURT (TAXI RANK)

12.7 2202EN2202EN00053913 - WHITE MOUNTAIN POLICE STATION TO ESCOURT

STATE OF THE PROPERTY OF THE STATEON, TAKE 128, LOADING PASSENGERS THERE, DRIVE THROUGH BHEKUZULU AREA, PASS TATAZELA HIGH SCHOOL, TURN RIGHT TO P10 TENSION, MORLEGH, JOIN BROOM CLIFF ROAD TO ALEXANDRA STREET, TOWARDS TAXI RANK, LOADING PASSENGERS AND RETURN.

2001A12202EF00053914 - LOSKOP TO WINTERTON 12.8

FROM AMANGWE TRIBAL COURT (TAXI RANK), TAKE LEFT JOIN PIO, LOADING AND OFF LOADING, TURN RIGHT TO R800, STRAIGHT TO WINTERTON, LOADING AND OFFLOADING, LOADING AT WINTERTON AND RETURN ALONG THE SAME ROUTE.

2202EN2202EN00053915 - NKOMOKAZINI TO ESCOURT 12.9

FROM NKOMOKAZINI TAKE MOTEL ROAD, TURN LEFT TO P10, OFFLOADING PASSENGERS, BATA SHOE COMPANY, LINDOKUHLE STORE, JAFTER STORE, ROSEDALE, DRYCOTT, TENSION, MORLEGH, JOIN BROOMCLIFF ROAD TO ALEXANDRA STREET TOWARDS TAXI RANK, OFFLOADING, LOADING PASSENGERS AND RETURN ALONG THE SAME ROUTE.

12.10 2001A12202EN10053918 - ROSEDALE TO ESTCOURT

FROM ROSEDALE LOADING PASSENGERS, TURN RIGHT TO P10, PASS DRYCOTT, TENSION, MORLEGH, JOIN BROOMCLIFF ROAD TO ALEXANDRA STREET TOWARDS TAXI RANK, OFFLOADING, LOADING PASSENGERS AND RETURN ALONG THE SAME ROUTE.

12.11 2202FN2202FN00053919 - KWAVALA TO ESTCOURT

FROM KWAVALA, MANDABENI, MADIPHINI, TURN RIGHT TO JOIN DI252, BUTHELEZI GARAGE, PICK UP PASSENGERS AND LOADING TURN RIGHT JOIN P10, OFFLOADING PASSENGERS, NO LOADING PASSENGERS AT BATA SHOE COMPANY, LINDOKUHLE STORE, JAFTER STORE, ROSEDALE, DRYCOTT, TENSION, MORLEGH, JOIN BROOMCLIFF ROAD TO ALEXANDRA STREET TOWARDS TAXI RANK, OFFLOADING, LOADING PASSENGERS AND RETURN ALONG THE SAME ROUTE.



REGION: ALL

LGKZNG13-2022-JUN

12.12 | 2202EN2202EN00053920 - MADOLOBHENI TO ESTCOURT

FROM MADOLOBHENI TAKE D1252, DLOTSHENI, MZONZWQANE, SIMANGAMEHLO, LOADING PASSENGERS THERE, PASS HADEBE STORE, MAGQAWE, MYANGWENI, EMADOLOBHENI, KWAVAL, MANDABENI, MADIPHINI, TURN RIGHT TO JOIN D1252, BUTHELEZI GARAGE, PICK UP PASSENGERS AND LOADING TURN RIGHT JOIN P10, OFFLOADING PASSENGERS, NO LOADING P[ASSENGERS AT BATA SHOE COMPANY, LINDOKUHLE STORE, JAFTEER STORE, ROSEDALE, DRYCOTT, TENSION, MORLEGH, JOIN BROOMCLIFF ROAD TO ALEXANDRA STREET TOWARDS TAXI RANK, OFFLOADING, LOADING PASSENGERS AND RETURN ALONG THE SAME ROUTE.

12.13 | 2202EN2202EN00053921 - MANDEBENI TO ESTCOURT

FROM MANDABENI, MADIPHINI, TURN RIGHT TO JOIN D1252, BUTHELEZI GARAGE, PICK UP AND LOADING PASSENGERS, TURN RIGHT JOIN P10, OFFLOADING PASSENGERS, NO LOADING PASSENGERS AT BATA SHOE COMPANY, LINDOKUHLE STORE, JAFTER STORE, ROSEDALE, DRYCOTT, TENSION, MERLEGH, JOIN BROOMCLIFF ROAD TO ALEXANDRA STREET TOWARDS TAXI RANK OFFLOADING, LOADING PASSENGERS AND RETURN AND RETURN ALONG THE SAME ROUTE.

12.14 2202EN2202EN00053922 - MAKEKENI TO ESTCOURT

FROM MAKEKENI TO MADIPHINI, TURN RIGHT TO JOIN D1252, BUTHELEZI GARAGE, PICK UP PASSENGERS AND LOADING PASSENGERS, TURN RIGHT JOIN P10, OFFLOADING PASSENGERS, NO LOADING PASSENGERS AT BATA SHOE COMPANY, LINDOKUHLE STORE, JAFTER STORE, ROSEDALE, DRYCOTT, TENSION, MORLEGH, JOIN BROOMCLIFF ROAD TO ALEXANDRA STREET TOWARDS TAXI RANK, OFFLOADING, LOADING PASSENGERS AND RETURN AND RETURN ALONG THE SAME ROUTE.

12.15 | 2202EN2202EN00053923 - NGODINI TO ESTCOURT

FROM NGODINI TO MAKEKENI TO MADIPHINI, TURN RIGHT TO JOIN D1252, BUTHELEZI GARAGE, PICK UP PASSENGERS AND LOADING PASSENGERS, TURN RIGHT JOIN P10, OFFLOADING PASSENGERS, NO LOADING PASSENGERS AT BATA SHOE COMPANY, LINDOKUHLE STORE, JAFTER STORE, ROSEDALE, DRYCOTT, TENSION, MORLEGH, JOIN BROOMCLIFF ROAD TO ALEXANDRA STREET TOWARDS TAXI RANK, OFFLOADING, LOADING PASSENGERS AND RETURN.

FROM ESTCOURT TAXI RANK, TURN LEFT TO ALEXANDRA STREET, JOIN BROOMCLIFF ROAD, TURN RIGHT JOIN 190, NO PICKING PASSENGERS AT MOERIGH, TENSION, DRYCOTT, ROSEDALE, JAPHTAR STORE, BATA SHOE COMPANY, TURN LEFT JOIN 19252, PICK UP PASSENGERS AND OFFLOADING PASSENGERS AT KWABUTHELEZI STORE, MADIPHINI TO NGODINI. (TO PROVIDE A RANK PERMIT)

12.16 2202EN2202EN00053924 - NYEZANE TO ESTCOURT

FROM NYEZANE TAKE D1252 TO MADIPHINI, TURN RIGHT TO JOIN D1252, BUTHELEZI GARAGE, LOADING PASSENGERS, TURN RIGHT JOIN P10, OFFLOADING PASSENGERS, NO LOADING PASSENGERS AT BATA SHOE COMPANY, LINDOKUHLE STORE, JAFTER, STORE, ROSEDALE, DRYCOTT, TENSION, MORLEGH, JOIN BROOMCLIFF ROAD TO ALEXANDRA STREET TOWARDS TAXI RANK OFFLOADING, LOADING PASSENGERS AND RETURN ALONG THE SAME ROUTE.

12.17 2202EN2202EN00053925 - MQEDANDABA TO ESTCOURT

FROM MOEDANDABA TAKE MOTEL ROAD, LOADING PASSENGERS THERE, JOIN P10, PASS DLANGALALA STORE, MDUNTSHINI, MJWAYELI, BHENGU STORE, SAVEMORE, CLINIC, BATA SHOE COMPANY, KWAMDAKANE, LOSKOP POLICE STATION, LINDOKUHLE STORE, JAFTER STORE, ROSEDALE, DRYCOTT, TENSION, MORLEGH JOIN BROOMCLIFF ROAD TO ALEXANDRA STREET TOWARDS TAXI RANK, OFFLOADING, LOADING AND RETURN ALONC THE SAME ROUTE.

RETURN.

FROM ESTCOURT TAXI RANK, TURN LEFT TO ALEXANDRA STREET, JOIN BROOMCLIFFE ROAD, TURN RIGHT #0, NO PICKING PASSENGERS AT MOERIGH, TENSION, DRYCOTT, PICK UP PASSENGERS AT ROSEDALE, JAPHTAR STORE, TURN RIGHT TO MQEDANDABA.

12.18 2202EN2202EN00053926 - TATANE TO ESTCOURT

FROM TATANE TAKE ROAD RO TO ESTCOURT LOADING PASSENGERS AT AMANGWE TAXI RANK, PASS BATA SHOE COMPANY, ALONG THE WAY, PASS LINDOKUHLE STORE, JAFTER STORE, ROSEDALE, NO LOADING PASSENGERS AT DRYCOTT, TENSION, MORLEGH, JOIN BROOMCLIFF ROAD TO ALEXANDRA STREET TOWARDS TAXI RANK, OFFLOADING, LOADING PASSENGERS.

RETURN

FROM ESTCOURT TAXI RANK, TURN LEFT TO ALEXANDRA STREET, JOIN BROOMCLIFFE ROAD, TURN RIGHT JOIN RO, NO PICKING UP PASSENGERS AT MOERIGHT, TENSION, DRYCOTT, PICK UP PASSENGERS AT ROSEDALE, JAPTHAR STORE, BATA SHOE COMPANY, STRAIGHT TO AMANGWE TRIBAL COURT TAXI RANK.

12.19 2001A12202EN10053927 - LOSKOP TO ESTCOURT

FROM DLANGALALA STORE LOSKOP MDUTSHINI JOIN D214 MJWAYELI PRIMARY SCHOOL BHENGU STORE. SAVE MOR STORE, CLINIC JOIN P10 LOADING, BATA SHOE CO. KWAMDAKANE, LOSKOP POLICE STATION, LINDOKUHLE DRYCOTT STORE OFF- LOADING TENISIN MOONILIEGH TURN LEFT JOIN BROOMCLIFF ROAD, TONGAAT, MASONITE TURN RIGHT JOIN ALEXANDRA STREET TURN RIGHT COME TO ESTCOURT.

FROM ESTCOURT TAXI RANK TURN LEFT TO PHILIP STREET AND TURN RIGHT TO LOSKOP ROAD R0 TO AMANGWE TAXI RANK AND RETURN.

12.20 2202EN2202EN00053930 - MYANGWENI TO ESTCOURT

FROM AMANGWE TAXI RANK VIA D1252 MYANGWENI, SLIMANGAMEHLO, EMADOLOBHENI, MFOLOMA, NYAMAMBI, MANDABENI, NGODINI OFF LOADING AT LOSKOP AT THE P10 NO LOADING GO TO ESTCOURT TAXI RANK VIA BROOMCLIFF ROAD TO ALEXANDRA STREET INTO TAXI RANK.

5)



GAZETTE

LGKZNG13-2022-JUN

REGION: ALL

Application Number: APP0141451 1)

ID NO. NOT APPLICABLE

Applicant: AN DUBE ID NO. 6209090341083 3)

Association: MANDINI-SUNDUMBILI AND TUGELA TAXI O.A

Gazette Number: LGKZNG13-2022-JUN 2) 4)

Applicant Address: PO BOX 162 MANDENI

4490

Existing Licence Holder Address: NOT APPLICABLE 6)

Existing Licence Holder: NOT APPLICABLE

Type of application: NEW OPERATING LICENCE Vehicle Type: MINIBUS

8) Operating Licence Number: LGKZN0903000235

10) 1 X 15 (SEATED) + 0 (STANDING)

Region: ILEMBE 11)

2206WA2206W900047517 - MANDINI TAXI RANK TO NONGOMA

FROM MANDINI TAXI RANK USE THE OUTWARDS ROUTES AS STATED IN ROUTE2 ABOVE THEN ALONG P66 BECOMING KING DINIZULU HIGHWAY IN ULUNDI WHICH CHANGES BACK TO 166 AFTER PASSING ULUNDI, THEN IN NONGOMA STILL ALONG THE SAME ROUTE TURN LEFT INTO NONGOMA TAXI RANK.

FROM NONGOMA TAXI RANK TURN RIGHT INTO P66 THEN PROCEED STRAIGHT TO THE STARTING POINT USING THE SAME FORWARD ROUTE

12.2 2206WA2202H110047518 - MANDINI TO EMPANGENI

FROM MANDINI TAXI RANK EITHER DRIVE ALONG ROAD NO.P459 THEN JOIN ROAD NO.258 TOWARDS R102 NORTHWARDS OR DRIVE ALONG ROAD NO.P459 BECOMING WHITE STREET AT ISITHEBE AND PROCEED ALONG AS DETAILED ABOVE IN ROUTEZ TOWARDS R102,AT EMPANGENI R102 BECOMES GRANTHAM HIGHWAY THEN TURN RIGHT TOWARDS FOURTH AVENUE CIRCLE THEN LEFT AND DRIVE ALONG TANNER ROAD THEN RIGHT INTO A DRIVE-WAY WHICH LEADS TO EMPANGENI TAXI RANK A AND FINALLY LEFT INTO A LONG DISTANCE TAXI RANK.

REVERSE ROUTE.

FROM EMPANGENI TAXI RANK JOIN TANNER ROAD THEN TURN LEFT AND DRIVE INTO FOURTH AVENUE CIRCLE AND PROCEED ALONG #02, USE THE SAME FORWARD ROUTE TO DRIVE BACK TO THE STARTING POINT.

12.3 2206WA1205GJ10047523 - MANDINI TO STANGER

> FROM MANDINI TAXI RANK MAKE USE OF OUTWARD ROUTES AS DETAILED IN ROUTE1 ABOVE THEN AT. AN INTERSECTION OF FI02 AND BLYTHEDALE BEACH IN STANGER TURN RIGHT. INTO LINK STREET AND RIGHT AGAIN JOINING BALCOMB STREET THEN LEFT INTO STANGER TAXI RANK. RETURN USING THE SAME ROUTE

USING THE SAME PROCEE

2206WA2206LS10047529 - MANDINI TAXI RANK TO DURBAN TAXI RANK

FROM MANDINI TAXI RANK PROCEED ALONG AN OUTWARD ROAD FROM THE RANK THEN TURN RIGHT INTO ROAD NO.R59, DRIVE ALONG THEN

TURN LEFT INTO ROAD NO.258 THEN PROCEED ONTO AN ON RAMP TO RIO2, TURN LEFT SOUTHWARDS ALONG RIO2 AT STANGER TURN LEFT INTO

BLYTHEDALE BEACH DRIVE ALONG R74 AND THEN JOIN INTO N2 FREEWAY. PROCEED ALONG Nº FREEWAY AND TURN LEFT AT UMHLANGA INTO M¹

LEFT INTO M4, THEN PROCEED TOWARDS THE CITY CENTRE ALONG Mª AND TURN RIGHT INTO M17W ARGYLE ROAD THEN LEFT INTO RIO2 UMGENI

ROAD, PROCEED ALONG AND TURN RIGHT INTO LEOPOLD STREET THEN LEFT MARKET ROAD AND THEN JOIN WILLIAMS ROAD. TURN RIGHT INTO

SMITH STREET THEN RIGHT INTO WARWICK AVENUE. RIGHT INTO ALICE STREET AND THEN LEFT INTO ALBERT STREET AND PARK ON THE RIGHT

INTO THE TEACHERS CENTRE TAY! RANK INTO THE TEACHER'S CENTRE TAXI BANK

ALTERNATIVE ROUTE
FROM MANDINI TAXI RANK PROCEED AS STATED ABOVE IN ROUTE1.ALONG ROAD NO.258 TURN RIGHT INTO N2 FREEWAY DRIVE ALONG AND AT E.B.
CLOETE JUNCTION TURN LEFT INTO N3 TOWARDS EAST THEN JOIN OLD DUTCH ROAD BECOMING ALICE STREET THEN RIGHT INTO MARKET ROAD
PROCEED ALONG AND DROP OFF PASSENGERS AT BEREA STATION THEN PROCEED ALONG WILLIAMS ROAD AND TURN RIGHT INTO SMIT STREET AND PROCEED AS STATED ABOVE TO THE FINAL DESTINATION

RETURN ROUTE

FROM TEACHER'S CENTRE TAXI RANK EITHER RIGHT INTO UMGENI ROAD TURN RIGHT INTO LEOPOLD STREET AND JOIN CANONGATE ROAD THEN PROCEED STRAIGHT INTO N3 FREEWAY AND DRIVE BACKWARDS USING THE SAME FORWARD ROUTE AS STATED ABOVE OR DRIVE ALONG UMGENI ROAD THEN PROCEED AS STATED IN THE FORWARD ROUTE ABOVE.

12.5

2206WA2100DX10047487 - MANDINI TAXI RANK TO MELMOTH TAXI RANK FROM MANDINI TAXI RANK USE THE OUTWARD ROUTES AS STATED IN ROUTE2 ABOVE THEN ALONG R66/ R34 MELMOTH BECOMING PIET RETIEF STREET TURN RIGHT INTO VICTORIA STREET AND THEN TURN LEFT INTO MELMOTH TAXI RANK.

FROM MELMOTH TAXI RANK TURN RIGHT INTO VICTORIA STREET AND LEFT INTO PIET RETIEF STREET BECOMING 1866 PROCEED ALONG BACKWARDS TO THE STARTING POINT USING THE SAME FORWARD ROUTE.

12.6

2206WA22076I10047489 - MANDINI TAXI RANK TO ULUNDI TAXI RANK FROM MANDINI TAXI RANK USE THE OUTWARD ROUTES AS STATED IN ROUTE2 ABOVE THEN ALONG R66/ R34 BECOMING R66 WHICH CHANGES INTO KING DINIZULU HIGHWAY IN ULUNDI TURN RIGHT INTO PRINCESS MAGOGO STREET THEN LEFT INTO ULUNDI TAXI RANK.

FROM ULUNDI TAXI RANK TURN RIGHT INTO PRINCESS MAGOGO STREET THEN LEFT INTO KING DINIZULU HIGHWAY BECOMING R66 THEN DRIVE BACKWARDS ALONG THE SAME FORWARD ROUTE.



GAZETTE LGKZNG13-2022-JUN

REGION: ALL

12.7 2206WA22071T10047514 - MANDINI TO ESHOWE

FROM MANDINI TAXI RANK TURN LEFT INTO ROAD NO.P459 BECOMING WHITE STREET AT ISITHEBE WHICH ALSO CHANGES INTO ROAD NO.P265, PROCEED ALONG AND TURN LEFT AND JOIN RIOZ TURN LEFT AND PROCEED ALONG R66, TURN LEFT INTO ROAD NO.P323 BECOMING JOHN ROSS HIGHWAY THEN RIGHT INTO OSBORNE ROAD AND INTO A ROAD WHICH LEADS TO ESHOWE TAXI RANK.

FROM MANDINI TAXI RANK TURN RIGHT INTO ROAD NO.459 TURN LEFT INTO ROAD NO. 258 PROCEED STRAIGHT AND TURN LEFT INTO R102 THEN DRIVE ALONG AS STATED ABOVE TO THE FINAL DESTINATION.

ALTERNATIVELY:

DRIVE ALONG ROAD NO.258 AND TURN LEFT INTO N2 FREE WAY THEN LEFT INTO P66 ESHOWE DIRECTION AND PROCEED ALONG R66 THEN LEFT TURN INTO KANGELA ROAD AND LEFT TURN IN TO MANGOSUTHU BUTHELEZI DRIVE AND LEFT INTO OSBORNE ROAD THEN RIGHT INTO A ROAD WHICH LEADS TO ESHOWE TAXI RANK.

REVERSE ROUTE: FROM ESHOWE TAXI RANK TURN LEFT INTO MAIN ROAD THEN RIGHT INTO JOHN ROSS HIGHWAY BECOMING ROAD NO.7823 AND THEN DRIVE BACKWARDS USING THE SAME FORWARD ROUTE OR FROM JOHN ROSS HIGHWAY PROCEED INTO OSBORNE ROAD, THEN RIGHT INTO MANGOSUTHU BUTHELEZI DRIVE AND RIGHT INTO KANGELA ROAD THEN RIGHT INTO 1766 AND DRIVE BACKWARDS USING THE SAME FORWARD

2206WA2206W900047516 - MANDINI TAXI RANK TO MTUBATUBA TAXI RANK FROM MANDINI TAXI RANK USE THE OUTWARD ROUTES MENTIONED IN ROUTE 2 ABOVE THEN ALONG ROAD NO. 258 TURN LEFT AND PROCEED ALONG N2 FREE WAY. DRIVE ALONG N2 AND AFTER PASSING KWAMSANE TOWNSHIP TURN RIGHT INTO ROAD NO. 2237/ R618 PROCEED ALONG THEN TURN LEFT INTO RIVERVIEW ROAD AND THEN RIGHT INTO INYATHI ROAD RIGHT AGAIN INTO INKOSI. MTUBATUBA ROAD THEN PROCEED STRAIGHT

RETURN ROUTE

FROM MTUBATUBA TAXI RANK DRIVE ALONG INKOSI MTUBATUBA ROAD THE TURN LEFT INTO INYATHI ROAD AND THEN DRIVE BACKWARDS USING THE SAME FORWARD ROUTE.

12.9

2206WA22074410047527 - MANDINI TAXI RANK TO MKUZE TAXI RANK FROM MANDINI TAXI RANK MAKE USE OF OUTWARDS ROUTES AS DETAILED IN ROUTES8 & 9 ABOVE, THEN ALONG R102 PROCEED ALONG AS STATED IN ROUTE 14 ABOVE AND ARRIVE AT MKUZE TAXI RANK.



LGKZNG13-2022-JUN

REGION: ALL

1) Application Number: APP0141381

Applicant: VW MHLONGO ID NO. 5310105881088 Association: NOT AVAILABLE 3)

Existing Licence Holder: NOT APPLICABLE ID NO. NOT APPLICABLE 5)

Type of application: NEW OPERATING LICENCE 7)

Vehicle Type: OTHER

11) Region: ETHEKWENI AND ILEMBE

Gazette Number: LGKZNG13-2022-JUN 2)

Applicant Address: 4) 68 BARRON ROAD HILLCREST 3610

Existing Licence Holder Address: NOT APPLICABLE 6)

Operating Licence Number: NOTAVAILABLE 8)

1 X 0 (SEATED) 10)

KZPRERC2871363 - SCHOLARS AND THEIR PERSONAL EFFECTS:
NO.10111 UMGABABA TO SHESHISA PRIMARY SCHOOL
THE VEHICLE START AT HOME HOUSE NO.10111 UMGABABA, THEN TURN LEFT TO JOIN UNNAMED ROAD PROCEED TO HOUSE NO.210119 AND PICK UP
4 LEARNERS AND PROCEED TO HOUSE NO.10125 AND PICK UP 2 LEARNERS AND PROCEED TO T-JUNCTION TURN RIGHT TO JOIN UNNAMED ROAD
AND PROCEED TO HOUSE NO.11512 AND PICK UP 3 TO HOUSE NO.11521 AND PICK UP 4 LEARNERS, PROCEED TO HOUSE NO.11525 AND PICK UP 3
LEARNERS PROCEED STRAIGHT AT T-JUNCTION TURN RIGHT TO JOIN AN UNNAMED ROAD PROCEED TO HOUSE NO.2021 AND PICK UP 2 LEARNERS
AND PROCEED TO HOUSE NO.2021 AND PICK UP 4 LEARNERS PROCEED STRAIGHT AT T-JUNCTION TURN LEFT TO JOIN P37 PROCEED PASS KWAMASAYA GARDEN AND PROCEED STRAIGHT TO JOIN SIDIYA HIGHWAY PROCEED STRAIGHT AT CROSS ROAD TURN LEFT STILL ON SIDIYA HIGHWAY
PROCEED AT T-JUNCTION TURN LEFT AND TURN RIGHT TO JOIN SIBHAKADA ROAD PROCEED TO REACH SHESHISA PRIMARY SCHOOL AND DROP OFI
ALL THE LEARNERS.
I THEN PARK THE VEHICLE NEXT TO SCHOOL AND WAIT FOR SCHOOL DEPARTURE. I USE THE SAME ROUTE TO DROP OFF ALL LEARNERS AT THEIR
RESPECTIVE HOMES.

RESPECTIVE HOMES.



LGKZNG13-2022-JUN

REGION: ALL

1) Application Number: APP0141380

Applicant: VW MHLONGO ID NO. 5310105881088 Association: NOT AVAILABLE 3)

Existing Licence Holder: NOT APPLICABLE ID NO. NOT APPLICABLE 5)

Type of application: NEW OPERATING LICENCE 7)

Vehicle Type: OTHER

11) Region: ETHEKWENI AND ILEMBE

Gazette Number: LGKZNG13-2022-JUN 2)

Applicant Address: 4) 68 BARRON ROAD HILLCREST 3610

Existing Licence Holder Address: NOT APPLICABLE 6)

Operating Licence Number: NOTAVAILABLE 8)

1 X 0 (SEATED) 10)

KZPRERC2871412 - SCHOLARS AND THEIR PERSONAL EFFECTS:
NO.10111 UMGABABA TO MAGABENI PRIMARY SCHOOL
THE VEHICLE START AT HOME HOUSE NO.10111 UMGABABA, TURN RIGHT TO JOIN AN UNNAMED ROAD PROCEED STRAIGHT TO HOUSE NO.10100 AND
PICK UP 1 LEARNER, PROCEED STRAIGHT TO HOUSE NO.10091 AND PICK UP 3 LEARNERS THEN PROCEED STRAIGHT AT T-JUNCTION TURN RIGHT TO
JOIN AN UNNAMED ROAD AND PROCEED STRAIGHT TO HOUSE NO.20141 AND PICK
UP 6 LEARNERS, PROCEED STRAIGHT AT T-JUNCTION TURN LEFT TO JOIN UNNAMED ROAD PROCEED AND PICK UP4 LEARNERS AT HOUSE NO.20144 AND PICK
UP 6 LEARNERS, PROCEED STRAIGHT AT T-JUNCTION TURN LEFT TO JOIN UNNAMED ROAD PROCEED AND PICK UP4 LEARNERS AT HOUSE NO.21517
PROCEED TO HOUSE NO.21517 AND PICK UP 3 LEARNERS, THEN MAKE A U-TURN AND PROCEED STRAIGHT AND TURN RIGHT TO JOIN ENRICESPRUIT ROAD AND PROCEED STRAIGHT
THEN TURN LEFT TO JOIN R102 AND PROCEED, THEN TURN RIGHT TO JOIN OUTER RING ROAD PROCEED TO SHELL GARAGE PROCEED STRAIGHT
AND TURN LEFT TO JOIN OAK ROAD STRAIGHT TURN RIGHT TO JOIN OUTER RING ROAD PROCEED TO SHELL GARAGE PROCEED STRAIGHT
AND PROCEED TO REACH MAGABENI PRIMARY SCHOOL AND DROP OFF ALL THE LEARNERS.
I THEN PARK THE VEHICLE NEXT TO SCHOOL AND WAIT FOR SCHOOL DEPARTURE. I USE THE SAME ROUTE TO DROP OFF ALL LEARNERS AT THEIR
RESPECTIVE HOMES.

This gazette is also available free online at www.gpwonline.co.za



LGKZNG13-2022-JUN

REGION: ALL

Application Number: APP0141379 1)

Applicant: VW MHLONGO 3) ID NO. 5310105881088 Association: NOT AVAILABLE

Existing Licence Holder: NOT APPLICABLE ID NO. NOT APPLICABLE 5)

Type of application: NEW OPERATING LICENCE 7)

Vehicle Type: OTHER

11) Region: ETHEKWENI AND ILEMBE

Gazette Number: LGKZNG13-2022-JUN 2)

Applicant Address: 4) 68 BARRON ROAD HILLCREST 3610

Existing Licence Holder Address: NOT APPLICABLE 6)

Operating Licence Number: NOTAVAILABLE 8)

1 X 0 (SEATED) 10)

KZPRERC2871461 - SCHOLARS AND THEIR PERSONAL EFFECTS:
NO.10111 UMGABABA TO NAIDOO MEMORIAL PRIMARY SCHOOL
THE VEHICLE STARTS AT HOME HOUSE No.10111 UMGABABA, PROCEED STRAIGHT AT T-JUNCTION TURN LEFT TO JOIN UNNAMED ROAD, TURN RIGHT
PROCEED TO HOUSE NO.15279 AND PICK UP 6 LEARNERS PROCEED TO HOUSE NO.15281 AND PICK UP 4 LEARNERS PROCEED STRAIGHT AT TJUNCTION TURN LEFT TO JOIN NYONIKAYIPHUMULI ROAD PROCEED AT HOUSE NO.21552 PICK UP 3 LEARNERS PROCEED TO HOUSE NO.21524 AND
PICK UP 2 LEARNERS PROCEED AT T-JUNCTION TURN RIGHT TO JOIN UNNAMED ROAD PROCEED AT T-JUNCTION TURN LEFT TO JOIN SIDIYA
HIGHWAY PROCEED AT T-JUNCTION TURN RIGHT TO JOIN PHEPHETHA ROAD PROCEED AT HOUSE NO.31519 PICK UP 1 LEARNERS PROCEED TO
HOUSE NO.31519 PICK UP 3 LEARNERS PROCEED TO HOUSE NO.41231 AND PICK UP 3 LEARNERS PROCEED STRAIGHT AT T-JUNCTION TURN LEFT TO
JOIN GIMA ROAD PROCEED STRAIGHT AT T-JUNCTION TURN RIGHT TO JOIN SIDIYA HIGHWAY PROCEED TO SHESHISA PRIMARY SCHOOL AND DROP
OFF 9 LEANNERS PROCEED WITH THE SAME ROAD AT CROSS ROADS TURN RIGHT STILL IN SISIYA HIGHWAY PROCEED STRAIGHT AT T-JUNCTION
TURN RIGHT TO JOIN P197-3 PROCEED STRAIGHT PASS UMKOMMAS DRIFT PRIMARY SCHOOL PROCEED AT THE ROBOTS TURN RIGHT STILL ON R973 PROCEED TILL I REACH NAIDOO MEMORIAL PRIMARY SCHOOL AND DROP OFF 13 LEARNERS.
I RETURN HOME PARK THE VEHICLE AND WAIT FOR SCHOOL DEPARTURES, I USE THE SAME ROUTE TO DROP THEM OFF THEIR HOMES.

This gazette is also available free online at www.gpwonline.co.za



LGKZNG13-2022-JUN

REGION: ALL

1) Application Number: APP0141460

Applicant: JS KHANYILE ID NO. 7502115285080
Association: NOT AVAILABLE 3)

Existing Licence Holder: NOT APPLICABLE 5)

ID NO. NOT APPLICABLE

Type of application: NEW OPERATING LICENCE

Vehicle Type: OTHER 9) 11) Region: ETHEKWENI AND ILEMBE

Gazette Number: LGKZNG13-2022-JUN 2)

Applicant Address: 4) 63 STREET 108771 LOT INANDA GLEBE INANDA 4309

Existing Licence Holder Address: 6)

Operating Licence Number: NOTAVAILABLE 8)

10) 1 X 0 (SEATED)

12.1

KZPRERC2871314 - SCHOLARS AND THEIR PERSONAL EFFECTS:
NO.63 STREET 108771, INANDA GLEBE AREA TO HIGHSTONE PRIMARY SCHOOL
THE VEHICLE START AT HOME HOUSE NO63 STREET 108771, INANDA GLEBE AREA WITH3 LEARNERS TURN RIGHT TO 108771 PROCEED STRAIGHT
TURN LEFT TO 108877 PROCEED AND PICK UP 3 LEARNERS AT HOUSE NO80 PROCEED STRAIGHT PICK UP 4 LEARNER AT HOUSE NO80 PROCEED
STRAIGHT TURN RIGHT TO 107614 STREET PROCEED STRAIGHT PICK UP 4 LEARNERS AT HOUSE NO88 PROCEED STRAIGHT PICK UP 1 LEARNER AT
HOUSE NO.90 U-TURN TO 108771 PROCEED STRAIGHT PASS INANDA POLICE STATION PROCEED PASS INANDA CASH AND CURRY PROCEED
STRAIGHT PASS UNDER THE MOON LOUNGE PROCEED STRAIGHT PASS ENGEN MONDLAMO CONVENIENCE PROCEED TO JOIN CURNICK NDLOVU
HIGHWAY PROCEED STRAIGHT TURN LEFT PROCEED STRAIGHT PASS ENGEN MONDLAMO CONVENIENCE PROCEED TO JOIN CURNICK NDLOVU
HIGHWAY PROCEED STRAIGHT TURN LEFT PROCEED STRAIGHT PASS ENGEN MONDLAMO CONVENIENCE PROCEED AND REACH HIGHSTONE
PRIMARY SCHOOL AND DROP OFF ALL LEARNERS.
I THEN PARK THE VEHICLE NEXT TO SCHOOL AND WAIT FOR SCHOOL DEPARTURE. I USE THE SAME ROUTE TO DROP OFF ALL LEARNERS AT THEIR
RESPECTIVE HOMES.

3)



GAZETTE

LGKZNG13-2022-JUN

REGION: ALL

1) Application Number: APP0141466

Applicant: S GUMEDE ID NO. 8803116269084 Association: NOT AVAILABLE

Existing Licence Holder: NOT APPLICABLE ID NO. NOT APPLICABLE 5)

Type of application: NEW OPERATING LICENCE 7)

Vehicle Type: OTHER

11) Region: ETHEKWENI AND ILEMBE

Applicant Address: 4) 40176 HLUHLUWE AREA AMANZIMTOTI

4126

2)

Existing Licence Holder Address: NOT APPLICABLE 6)

Operating Licence Number: NOTAVAILABLE 8)

Gazette Number: LGKZNG13-2022-JUN

1 X 0 (SEATED) 10)

KZPRERC2871265 - SCHOLARS AND THEIR PERSONAL EFFECTS:
NO.40176 HLUHLUWE AREA, MFUME MISSION TO IMFUME PRIMARY SCHOOL
THE VEHICLE STARTS AT HOME HOUSE NO.40176 HLUHLUWE AREA, MFUME MISSION WITH 3 LEARNERS TURN LEFT TO UNNAMED ROAD PROCEED
STRAIGHT AND TURN RIGHT TO 300321 STREET AND PICK UP 4 LEARNERS AT HOUSE NO.4172, PROCEED STRAIGHT AND PICK UP 4 LEARNERS AT HOUSE NO.4209 PROCEED STRAIGHT AND TURN LEFT TO 300484 AND PICK UP 3 LEARNERS AT HOUSE NO.3078, PROCEED STRAIGHT AND PICK UP 1
LEARNER AT HOUSE NO.3197 PROCEED STRAIGHT AT CROSS ROADS TURN RIGHT TO JOIN3004845 STREET PROCEED STRAIGHT PASS
INGQALABUTHO LOWER PRIMARY SCHOOL PROCEED AT CROSS ROADS TURN LEFT PROCEED TO IMFUME PRIMARY SCHOOL AND DROP OFF ALL
IL FARNERS LEARNERS

I PARK THE VEHICLE WAITING FOR SCHOOL DEPARTURE. I USE THE SAME ROUTE TO DROP OFF ALL LEARNERS AT THEIR RESPECTIVE HOMES.



LGKZNG13-2022-JUN

REGION: ALL

Application Number: APP0141469 1)

Applicant: RZ VILAKAZI 3) ID NO. 6305010577085 Association: NOT AVAILABLE

Existing Licence Holder: NOT APPLICABLE 5) ID NO. NOT APPLICABLE

Type of application: NEW OPERATING LICENCE

Region: ETHEKWENI AND ILEMBE 11)

Vehicle Type: OTHER 9)

Gazette Number: LGKZNG13-2022-JUN 2)

Applicant Address: 4) B56 BHEKANI DLAMINI ROAD UMLAZI B SECTION DURBAN 4031

Existing Licence Holder Address: 6)

Operating Licence Number: NOTAVAILABLE 8)

10) 1 X 0 (SEATED)

12.1

KZPRERC2871216 - SCHOLARS AND THEIR PERSONAL EFFECTS:

NO.B56 BHEKANI DLAMINI DRIVE TO ROSE HEIGHTS PRIMARY SCHOOL

THE VEHICLE START AT HOME HOUSE NO.B66 BHEKANI DLAMINI DRIVE WITH 2 LEARNERS AND TURN LEFT TO JOIN BHEKANI DLAMINI DRIVE TO PICK

UP 3 LEARNERS AT HOUSE NO.B64 THEN PROCEED STRAIGHT AND TURN RIGHT TO JOIN ZITININI DRIVE TO PICK UP 4 LEARNERS AT HOUSE NO.B62

PROCEED AND TURN RIGHT TO JOIN 242 STREET TO PICK UP 3 LEARNERS AT HOUSE NO.B73 THEN PROCEED STRAIGHT TO PICK UP 3 LEARNERS AT HOUSE NO.B81 THEN PROCEED STRAIGHT PASS MEMELA TUCK-SHOP AND TURN LEFT TO JOIN BHEKANI DLAMINI DRIVE THEN PROCEED STRAIGHT AND TURN RIGHT TO JOIN ZITININI DRIVE THEN PROCEED STRAIGHT AND TURN RIGHT TO JOIN SIBUSISO MDAKANE DRIVE PASS MAX LIFESTYLE

THEN PROCEED STRAIGHT AND TURN TO JOIN PRINCE MCWAYIZEN DRIVE THEN PROCEED STRAIGHT AND TURN RIGHT TO JOIN PHILA NOWANDWE

ROAD PROCEED AND TURN LEFT TO JOIN SABJEE ROAD THEN PROCEED STRAIGHT AND TURN RIGHT TO JOIN PROCEED STRAIGHT AND AVENUE PROCEED STRAIGHT AND TURN RIGHT TO JOIN PRICA MOWANDWE

ROAD PROCEED STRAIGHT AND EXIT W2 TO JOIN HIGGINSON HIGHWAY ON THE LEFT THEN PROCEED STRAIGHT PASS CLAIRWOOD HOSPITAL PROCEED

AND TURN RIGHT TO JOIN AVENUE PROCEED STRAIGHT PASS UMILATUZANA CIVIC SPORT CENTRE, THEN TURN LEFT TO JOIN STRAIGHT UNTIL

TURNING LEFT TO JOIN AUDARIUS ROAD, PROCEED STRAIGHT PASS WILLATUZANA CIVIC SPORT CENTRE, THEN TURN LEFT TO JOIN STAR STREET, PROCEED AND REACH PARKVIEW PRIMARY SCHOOL AND DROP OFFT LEARNERS, THEN PROCEED STRAIGHT WITH STAR STREET AND TURN LIFT TO JOIN ACCESS ROAD TO HIGGINSON HIGHWAY PROCEED STRAIGHT THEN PROCEED STRAIGHT THEN TURN LEFT TO JOIN ASTRAL DRIVE AND TURN LIFT TO MALLARD STREET AND AND THEN TURN LEFT TO JOIN ASTRAL DRIVE AND TURN LIFT TO MALLARD STREET AND AND THEN SULLA AVENUE AND TURN LIFT TO MALLARD STREET AND AND THEN THEN TURN LEFT TO HOAD PROCEED STRAIGHT PASS CARPENTER'S HOUSE CHURCH THEN TURN RIGHT TO JOIN BELLADONA AVENUE AND PROCEED STRAIGHT THEN REACH ROSE HEIGHTS PRIMARY SCHOOL AND DROP OFF THE LEARNERS.

IT HEN

RESPECTIVE HOMES.

12.8

2207YW2207YW00050660 - CHARTER SERVICE



GAZETTE

LGKZNG13-2022-JUN

	Transport Province of KwaZulu-Natal		REGION: ALL		
1)	Application Number: APP0141473	2)	Gazette Number: LGKZNG13-2022-JUN		
3)	Applicant: NB SIMELANE ID NO. 7905100542086 Association: ESIKHAWINI TAXI ASSOCIATION	4)	Applicant Address: PO BOX 761 ESIKHAWINI 3887		
5)	Existing Licence Holder: NOT APPLICABLE ID NO. NOT APPLICABLE	6)	Existing Licence Holder Address: NOT APPLICABLE		
7)	Type of application: NEW OPERATING LICENCE	8)	Operating Licence Number: NOTAVAILABLE		
9)	Vehicle Type: MINIBUS	10)	1 X 13 (SEATED) + 0 (STANDING)		
11)	Region: KING CETSHWAYO				
12.1	2207YW21004R10050659 - ESIKHAWINI TO DURBAN				
	DEPART ESIKHAWINI RANK, CARRY STRAIGHT INTO D1567, TURN ROAD, TURN LEFT INTO UMGENI ROAD, TURN RIGHT INTO LEOP STREET, OFF LOADING AT BEREA NEW MARKET DURBAN, RETUI	OLD STREET, OFF	LOADING AT DURBAN STATION, CARRY STRAIGHT TO MARKET		
12.2	2207YW2207W300050647 - ESIKHAWINI TO RICHARDSBAY				
	DEPART ESIKHAWINI TAXI RANK, TURN LEFT INTO MTHOMBONI I DOWN THE B10 (P106), PAST MADLANKALA, TURN RIGHT INTO R INTO BULLION BOULEVARD, THEN TURN LEFT INTO TAXI CITY RA	34 (JOHN ROSS PAF	RKWAY), TURN LEFT WEST CENTRAL ARTERIAL CARRY STRAIGHT		
12.3	2207YW2207W30050648 - ESIKHAWINI TO RICHARDS BAY VIA ALTON 2. DEPART ESIKHAWINI RANK, LEFT INTO MTHOMBONI ROAD, RIGHT INTO MDLEBE MPUMA (EAST), INTO MELONI (P106), CARRY ON STRAIGHT DOWN THE B10 (P106), PAST MADLANKALA, TURN RIGHT INTO R34 (JOHN ROSS PARKWAY), TURN RIGHT INTO ALUMINA ALLEE,100 METRES AWAY FROM THE ROAD, OFF LOADING AT BUS STOP (MARINGINI), RETURN. STRAIGHT ACROSS ALUMINA ALLEE, OFF LOADING AT AMALGAMATED, ENGINE GARAGE, IKHWEZI DEPORT BELL, SHELL GARAGE, ZCBF, DOLLAR DRIVE, TURN RIGHT AND LEFT INTO BULLION BOULEVARD AND TURN LEFT INTO TAXI RANK RICHARDSBAY, AND RETURN ALONG THE SAME ROUTE.				
12.4		II ROAD, CARRY ST IGHT DOWN THE B1	RAIGHT ACROSS MDLEBE MPUMA ROBOTS ALONG B8 7 TO 0 (P106), PAST MADLANKALA, TURN RIGHT INTO R34 (JOHN ROSS LION BOULEVARD, THEN LEFT INTO TAXI CITY RANK RICHARDSBA\		
12.5	2207YW2207XJ00050650 - ESIKHAWINI TO EMPANGENI RAIL				
	DEPART ESIKHAWINI RANK, TURN LEFT INTO MTHOMBONI ROAD R34 (JOHN ROSS PARKWAY), STRAIGHT INTO TANNER ROAD, OF RANK, OFF LOADING THEN TURN INTO MAIN ROAD, TURN LEFT A STREET, THEN LEFT INTO LOT63 TAXI RANK, TURN RIGHT INTO ITO EMPANGNI CIRCLE, LEFT INTO TANNER ROAD, THEN RIGHT I MAXWELL STREET, LEFT INTO LOT63, TAXI RANK EMPANGENI AI	FF LOADING AT KEN AND RIGHT GRANTI № (NGOYA X ROAD INTO B-RANK, TURN	-IAM HIGHWAY, BACK INTO 1934, TURN RIGHT INTO MAXWELL IS) STRAIGHT I RIGHT INTO TANNER ROAD, TURN LEFT INTO 1934, RIGHT INTO		
12.6	2207YW2207XJ00050654 - ESIKHAWINI TO EMPANGENI LOT63				
	DEPART ESIKHAWINI RANK, TURN LEFT INTO MTHOMBONI ROAD PARKWAY), STRAIGHT INTO MAIN ROAD, OFF LOADING AT SPEE TOTAL GARAGE, TURN RIGHT INTO MAXWELL STREET, THEN LEI	DY, TURN LEFT INT	O PRESIDENT SWART AVENUE, OFF LOADING AT CENTRAL PARK,		
12.7	2207YW2207XJ00050657 - ESIKHAWINI (PORT DUNFORD) TO EMP	PANGENI			
	DEPART ESIKHAWINI RANK TO PORT DUNFORD, ALONG 1537 TO STRAIGHT TO MASONGO X ROADS, TURN LEFT INTO MDLEBE MI MADLANKAL, TURN LEFT INTO R34 (JOHN ROSS PARKWAY), TUR MOTORS, LEFT INTO B-RANK, BACK INTO MAIN ROAD, LEFT AND INTO LOT 63 TAXI RANK EMPANGNI, AND RETURN ALONG THE SA	PUMA, RIGHT INTO RN LEFT INTO TANN RIGHT INTO GRAN	MELONI (P106), CARRY STRAIGHT DOWNTHE B10 (P106), PAST		

FROM ESIKHAWINI TAXI RANK TO POINT WITHIN THE PROVINCE OF KZN ONLY.NO PICKING UP OR SETTING DOWN OF PASSENGERS EN ROUTE.



GAZETTE LGKZNG13-2022-JUN

REGION: ALL

2207YW2207YW00050661 - 1.PASSENGERS MAY BE PICKED UP AND/OR SET DOWN ONLY AT DESIGNATED TAXI RANK OR TAXI STOP, WHICH SHALL EXCLUDE BUS STOPS.
2.ENTRY OR RANKING ON PRIVATE PROPERTY IS NOT PERMITTED WITHOUT 12.9

2.ENTRY OR RANKING ON PRIVATE PROPERTY IS NOT PERMITTED WITHOUT WRITTEN PERMISSION OF THE LANDLORD, A COPY OF WHICH MUST BE SUPPLIED TO THE BOARD.

3.WITHOUT HAVING ENTERED INTO AN AGREEMENT WITH OTHER OPERATORS ON A COMMON ROUTE, AS CONTEMPLATED BY SECTION88(2)(8) OF ACT 22 OF 2000, THE PICKING UP OR SETTING DOWN OF PASSENGERS ON SUCH ROUTE IS NOT PERMITTED. A COPY OF SUCH AGREEMENT MUST BE SUPPLIED TO THE BOARD.

4.AT RANKS, WHETHER ON — STREET OR OFF — STREET, ONLY THE TAXIS THAT CAN BE ACCOMODATED IN THE DEMARCATED AREA MAY OCCUPY THE RANK, EXCESS VEHICLES MUST HOLD ELSEWHERE AT DESIGNATED HOLDING AREAS.

5.RANK PERMITS OR LETTERS OF AUTHORITY MUST BE PRODUCED IN RESPECT OF ALL RANKS IN MANICIPAL AREAS, IN PARTICULAR MAJOR TOWNS AND CITIES AND IN PARTICULAR INTER-PROVINCIAL DESTINATIONS.

TOWNS AND CITIES AND IN PARTICULAR INTER-PROVINCIAL DESTINATIONS.

6.THE ALLOCATION OF ANY ROUTE OR PORTION OF A ROUTE IS SUBJECT TO THE CONDITION THAT IT HAS BEEN APPROVED AND ALLOCATED IN GOOD FAITH AND THAT SUCH ROUTE WILL BE INVALID SHOULD IT TRANSPIRE THAT THE ROUTE OR PORTION THEREOF WILL, OR HAS CAUSED CONFLICT DUE TO IT HAVING BEEN APPROVED BASED ON INCORRECT OR FALSE INFORMATION SUPPLIED TO THE BOARD OR AS A RESULT OF AN ERROR. IN SUCH INSTANCE THE OPERATING LICENCE MUST BE RETURNED TO THE BOARD FOR CORRECTION.

7.THE VEHICLE MUST BE COVERED BY MOTOR VEHICLE INSURANCE AS WELL AS PERSONAL LIABILITY INSURANCE.

2207YW220B8L00179114 - ESIKHAWINI TO KWADLANGEZWA.

FROM ESIKHAWINI AND THEREAFTER TURNING INTO MTHOMBONI ROAD ACROSS THE ROBOTS AND CARRYING STRAIGHT D1567 AND STRAIGHT ACROSS P2 (NGOYE ROAD) AND STRAIGHT INTO D361 AND THERE AFTER TURNING RIGHT TO UNGOYE UNIVERSITY, KWADLANGEZWA TAXI RANK (POST OFFICE) PICKING UP PASSENGERS AT KWADLANGEZWA TAXI RANK AND RETURN ALONG THE SAME ROUTE IN RESPECT OF ETA AND THE ROUTE DEPARTING KWADLANGEZWA TAXI RANK TO POST OFFICE, MFUNDO STREET, PICK UP AND DROP OFF PASSENGERS, STRAIGHT TO CROSS ROAD R102 TO ESIKHAWINI TAXI RANK SITUATED AT MTHOMBENI ROAD DROP OFF AND PICK UP, PASSENGERS AT ESIKHAWINI TAXI RANK AND RETURN ALONG THE SAME ROUTE IN RESPECT OF KTA, THE RETURN ROUTE FOR KTA SHALL EXACTLY BE SIMILAR AS THAT OF ETA BY DEFINITION.



LGKZNG13-2022-JUN

REGION: ALL

1) Application Number: APP0141485

3) Applicant: HP YALO ID NO. 7904050516083

Association: BAMBANANI TAXI ASSOCIATION(KZN)

5) Existing Licence Holder: BR MKHIZE

ID NO. 4803165657084

2) Gazette Number: LGKZNG13-2022-JUN

4) Applicant Address: PO BOX 16323 GAMALAKHE 4249

6) Existing Licence Holder Address: P O BOX 2362

P O BOX 2362 MARGATE

4275

Type of application: NORMAL TRANSFER 8) Operating Licence Number: LGKZN1003001338

10) 1 X 15 (SEATED) + 0 (STANDING)

7) Type of application. Notitivite

9) Vehicle Type: MINIBUS11) Region: UGU-OGWINI

12.1 2206FG220BGG00194259 - PORT EDWARD TO WOZA / NZIMAKWE ROUTE.

FROM PORT EDWARD TAXI RANK TURN RIGHT INTO MAIN ROAD ROBOT, PROCEED 16:1 TOLL TOWARDS MARGATE, PROCEED 16:1 PALM BEACH, TURN LEFT TOWARDS IZINGOLWENI. NZIMAKWE ROAD .--TARR ROAD, PROCEED TO MUNSTER ROAD ?MUNSTER SHOPPING CENTRE, TURN RIGHT INTO IZINGOLWENI GRAVEL ROAD PASS JERICHO STORE PICK UP AND DROP OFF AT GATE STORE, THONGASI ROAD 10:097, TURN RIGHT D0:861- WOZA ROAD, PROCEED STRAIGHT ALONG WOZA ROADD, TURN LEFT TO PORT EDWARD TAXI RANK.

12.2 2206FG220BGG00194260 - PORT EDWARD - XOLO/ GCILIMA ROUTE

FROM PORT EDWARD / XOLO/ GCILIMA ROUTEPORT EDWARD TAXI RANK TOWARDS XOLO ROUTE TRIBAL AREA, PORT EDWARD/ IZINGOLWENI TARR ROAD, TURN RIGHT PENDUKA TOWARDS GCILIMA AND MARGATE TAXI RANK, PROCEED WITH GRAVEL ROAD --- PENDUKA MANZAMHLOPHE GRAVEL ROAD, PROCEED PASS JABULANI STORE D1095 GRAVEL XOLO SERVICE GRAVEL ROAD, PROCEED ALONG TOWARDS GCILIMA, KWA MKHIZE STORE? DROP OFF AND PICK UP, TURN LEFT TO D1092 NKOTHANENI, TURN AROUND AT NKOTHANENI/THUTHUKA TAXI RANK, TURN RIGHT OKHUSHWINI GRAVEL ROAD, THOKOTHE ROAD SERVICE DELIHLAZO TAXI RANK, TURN AROUND SAME BACK.

12.3 2206FG22067A00194261 - PORT EDWARD TO PORT SHEPSTONE

FROM PORT EDWARD TAXI RANK TURN RIGHT TO THE ROBOT, AT THE ROBOT TURN LEFT TO **B**1 AND PROCEED WITH R61 TOWARDS MUNSTER PICK UP AND DROP OFF AT MUNSTER, PROCEED TO TRAFALGAR PICK UP AND DROP OFF AND PROCEED TOWARDS SAN LAMEER PICK UP AND DROP OFF MARINA BEACH PROCEED TOWARDS SOUTHBROOM BUS STOP PICK UP AND DROP, PROCEED STRAIGHT WITH R61, TURN LEFT TO ALFORD ROAD AND TURN RIGHT WITH ALFORD TO R620, PROCEED WITH R620 MARINE DRIVE TO MANABA PICK UP AND DROP OFF AT MANABA BUS STOP, PROCEED WITH MARINE DRIVE UVONGO PICK UP AND DROP OFF UVONGO BUS STOP, PROCEED TO ST MICHAELS PICK UP AND DROP OFF AT ST MICHAELS, PROCEED TO SHELLY BEACH STOP AT ABRI SPIES PICK UP AND DROP OFF, PROCEED WITH MARINE DRIVE TOWARDS MC DONALDS FARM STOP AND DROP OFF PORT SHEPSTONE TECHNIKON PROCEED WITH R61 TURN RIGHT AT QUARRY ROAD INTERSECTION TURN LEFT IN BAZLEY ROAD TURN LEFT INTO CORNNER ROAD TURN RIGHT IN MC ARTHUR STREET TURN RIGHT IN DENNIS SHEPSTONE TURN LEFT IN RYDER STREET ACROSS NELSON MANDELA INTO PORT SHEPSTONE TAXI RANK SAME ROUTE BACK TO PORT EDWARD. (CHANGE OF STARTING POINT) AS PER THE DECISION OF THE ROAD.

12.4 2206EV2206EZ00194264 - MVUTSHINI TO MARGATE.

FROM MVUTSHINI STAR POINTS TAXI RANK, PROCEED WITH GRAVEL ROAD TO MANKUNTSHANE PICK UP AT MBHELE BUS STOP, TURN RIGHT TO D1091 AT BANGUNI STORE PICK UP BANGUNI STORE, PROCEED THEN TURN LEFT INTO GRAVEL ROAD OATLANDS TOWARDS GAMALAKHE, TURN RIGHT INTO FASCADALE ROAD TO RAMSGATE PICK UP AND DROP OFF RAMSGATE TURN LEFT WITH 1620 TO MARGATE-PROCEED WITH MARINE DRIVE TURN RIGHT TO MARGATE TAXI RANK, SAME ROUTE BACK TO MVUTSHINI.

12.5 2206EO2206EZ00194265 - 8.GCILIMA ROUTE TO MARGATE.

FROM GCILIMA TAXI RANK, GCILIMA ROAD, MARGATE SERVICE TURN LEFT NKAMPINI MBAMBI HIGH SCHOOL PICK UP AND DROP OFF, MOADI STOPPING ZONE TURN RIGHT 1203 BHOKODISA, STOP AT MHLABULUNGILE SCHOOL, THANDOKUHLE / SHAKA STORE DROP OFF AND PICK UP, PROCEED ALONG 1203, TURN LEFT AT R81 TOWARDS MARGATE, TURN LEFT AT RAMSGATE TURN OFF, TURN LEFT IN MARINE DRIVE, TURN RIGHT INTO EMOYENI TAXI RANK, AND RETURN OPPOSITE ROUTE BACK.

12.6 220BGY2206EZ00194266 - .LAMONT ROUTE- MARGATE

FROM MANKUNTSHANE RANK, TURN RIGHT GRAVEL ROAD D1091, STOP MLONDE HIGH SCHOOL, PROCEED ALONG D1091 GRAVEL ROAD, DLAMINI STOP PICK UP AND DROP OFF, MTHOMBOTHI SCHOOL STOPPING ZONE, PROCEED ALONG TO LUDIMALA CLINIC --- PICK UP AND DROP OFF ZONE, LAMONT BIG STOP? DROP OFF AND PICK UP? DIP TANK, TURN OFF TO SERVICE ROAD NGWEMABALA, TURN TOWARDS SUNDUZA TAXI RANK. USE THE SAME ROUTE BACK TO MARGATE TAXI RANK AND RETURN.

12.7 220BGG2206EZ00194262 - PORT EDWARD TO MARGATE.

FROM PORT EDWARD TAXI RANK TURN RIGHT TO THE ROBOT, AT THE ROBOT TURN LEFT TO **B**1 AND PROCEED WITH R61 TOWARDS MUNSTER PICK UP AND DROP OFF AT MUNSTER, PROCEED TO TRAFALGAR PICK UP AND DROP OFF AND PROCEED TOWARDS SAN LAMEER PICK UP AND DROP OFF MARINA BEACH PROCEED TOWARDS SOUTHBROOM BUS STOP PICK UP AND DROP OFF, PROCEED STRAIGHT WITH R81, TURN LEFT TO ALFORD ROAD AND TURN RIGHT WITH ALFORD TO P620, PROCEED WITH R620 TO EMOYENI TAXI RANK, SAME ROUTE BACK TO THE RANK.

12.8 2206EO2206EZ00194263 - GCILIMA TO MARGATE GCILIMA TAXI RANK.

FROM GCILIMA R-D MARGATE, SERVICE TURN LEFT NKAMPINI-MBAMBI HIGH SCHOOL PICK UP DROP OFF MQADI STOPPING ZONE, TURN RIGHT D203-BHOKODISA, STOP AT MHLABULUNGILE SCHOOL, THANDOKUHLE STORE/SHAKA STORE DROP OFF AND PICK UP, PROCEED ALONG 203, TURN LEFT R61 TOWARDS MARGATE, TURN LEFT AT RAMSGATE TURN OFF, TURN RIGHT AT ALFORD AVENUE, TURN LEFT IN MARINE DRIVE, TURN INTO EMOYEI TAXI RANK. RETURN SAME BACK TO GCILIMA.

12.9 220BGG2206FG00194258 - PORT EDWARD / BRAEMAR/IZINGOLWENI/ MARGATE ROUTE

STARTING POINT – BREAMER ROAD, IZINGOLWENI, PORT EDWARD TURN LEFT INTO BREAMER ROAD. PROCEED ALONG BREAMER ROAD TOWARDS IZINGOLWENI, TURN RIGHT- GRAVEL ROAD BREAMER /NZIMAKWE ROAD, ENKONENI STORE- DROP OFF AND PICK UP, PROCEED ALONG GRAVEL ROAD – ENKONENI TOWARDS NZIMAKWE, PROCEED ALONG, PASS ENTABENI SCHOOL, PROCEED SOMPISI STORE, TURN LEFT 1861 TO WOZA, PROCEED TO BHAMBULA TAXI RANK, THONGASI ROAD TOWARDS PORT EDWARD, PROCEED PASS THONGASI SCHOOL, THONGASI TAXI RANK, BALULA ROAD, TURN RIGHT TOWARDS PORT EDWARD TAXI RANK, SAME ROUTINE BACK.



LGKZNG13-2022-JUN

REGION: ALL

Application Number: APP0141486 1)

Applicant: R ESSOP 3) ID NO. 9003155459089 Association: SOUTH & NORTH BEACH ADDINGTON TAXI ASSOCIATION

Existing Licence Holder: NOT APPLICABLE 5) ID NO. NOT APPLICABLE

Type of application: NEW OPERATING LICENCE

Vehicle Type: MINIBUS 9)

Region: DURBAN CENTRAL 11)

Gazette Number: LGKZNG13-2022-JUN 2)

Applicant Address: 4) 295 FLORIDA MORNINGSIDE DURBAN 4001

Existing Licence Holder Address: 6)

Operating Licence Number: LGKZN1303000576 8)

1 X 15 (SEATED) + 0 (STANDING) 10)

21004R239JGS00142027 - ADDINGTON HOSPITAL (RANK112) TO BEREA ROAD. 12.1

21004R239JGS00142027 - ADDINGTON HOSPITAL (RANK112) TO BEREA ROAD.
FROM RANK (112A) ON ERSKING TERRACE ADDINGTON HOSPITAL, LEFT INTO RUTHERFORD STREET PICK AND DROP, RIGHT INTO GILLESPIE STREET
PICK UP DROP, LEFT INTO BOSCOMBE PLACE AND ONTO MONTY NAICKER, PICK UP AND DROP ALONG THE WAY. RIGHT INTO STALWART SIMELANE
PICK UP AND DROP OFF, ONTO DAVID WEBSTER, INTO STEVE BIKO ROAD, PICK UP AND DROP OFF. LEFT INTO BOTANIC GARDENS ROAD PICK UP AND
DROP OFF, LEFT INTO KING DINIZULU ROAD PICK UP AND DROP OFF OPPOSITE BEREA CENTRE ON KING DINIZULU ROAD. RETURN TRIP FROM
BEREA ROAD TO RANK 112 A ADDINGTON HOSPITAL FROM BEREA ROAD (KING DINIZULU ROAD) OPPOSITE BEREA CENTRE, ONTO PIXLEY KASEME
STREET, RIGHT INTO MAHATIMA GHANDI ROAD, LEFT INTO BELL STREET, LEFT INTO PRINCE STREET RIGHT INTO SOUTH BEACH AVENUE, LEFT INTO
ERSKINE TERRACE INTO RANK 112A AT ADDINGTON HOSPITAL. PICKING UP AND DROPPING OFF ALONG THE WAY.

12.2 2206LS2206LS00142039 - BLUE LAGOON 112C TO BEREA ROAD THROUGH ST ANDREWS

FROM RANK 112C ON SNELL PARADE, INTO SUNCOAST CASINO THE DESIGNATED STOP, PICK UP AND DROP OFF, LEFT INTO SNELL PARADE, RIGHT INTO ARGYLE, LEFT INTO PLAYFAIR ROAD, RIGHT INTO SANDOWN ROAD, PICK UP AND DROP OFF, LEFT INTO SOL HARRIS CRESCENT, LEFT INTO SOMTSEU ROAD, RIGHT INTO PLAYFAIR LEFT INTO K E MASINGA ROAD, RIGHT INTO BOSCOMBE, LEFT INTO GILLESPIE STREET, RIGHT INTO PLAYFAIR, RIGHT INTO DR. PRIXLEY KASEME ROAD, LEFT INTO MATATMA GHANDT ANTON LEMBEDE, LEFT INTO BROAD STREET, RIGHT INTO STANDREW?S STREET, STOP AT THE DESIGNATED STOP AREA, THEN LEFT INTO JOSEPH NDULI, LEFT INTO ANTO LEMBEDE STREET, ONTO RANK 112B. PICKING UP AND DROPPING OFF ALONG THE WAY ON DESIGNATED AREAS.

RETURN: FROM RANK 112B IN BEREA ROAD (KING DINIZULU ROAD). PICK UP AND DROP OFF, RIGHT INTO PARK STREET PICK UP AND DROP OFF HELUMN: FROM HANK 1132 IN BEHEA ROAD (RING DINIZULD MOAD), PICK UP AND DROY OFF, RIGHT INTO PARK STREET PICK UP AND DROY OFF, RIGHT INTO PARK STREET PICK UP AND DROY OFF, RIGHT INTO AND THE STOREST STOP AT THE DESIGNATED STOP FOR PICK UP?S AND DROY OFF?S, LEFT INTO JOSEPH NDULI STREET, RIGHT INTO BRILLEY RASEME DROY OFF AND PICK UP ALONG THE WAY, LEFT INTO GILLESPIE STREET, RIGHT INTO BOSCOMBE PLACE, LEFT INTO K.E MASINGA ROAD, RIGHT INTO PLAYFAIR ROAD, LEFT INTO SOMTSEU ROAD, RIGHT INTO SOL HARRIS CRESCENT, RIGHT INTO SANDOWN ROAD, LEFT INTO PLAYFAIR ROAD, RIGHT INTO ARGYLE ROAD, LEFT INTO SNELL PARADE, RIGHT INTO DESIGNATED STOP AT SUNCOAST CASINO, THEN RIGHT INTO SNELL PARADE, LEFT INTO RANN 12C. PICKING UP AND DEOPPHING DEE ALONG THE WAY. AND DROPPING OFF ALONG THE WAY.

ALTERNATIVE ROUTE

ALTERNATIVE HOUTE
FROM 112C BLUE LAGOON THROUGH PINE STREET TO BEREA ROAD (KING DINIZULU) FROM RANK 112C ON SNELL PARADE, INTO SUN COAST CASINO
THE DESIGNATED STOP, PICK UP AND DROP OFF, LEFT INTO SNELL PARADE, RIGHT INTO ARGYLE, LEFT INTO PLAYFAIR, ROAD, RIGHT INTO SANDOW
ROAD, PICK UP AND DROP OFF, LEFT INTO SOL HARRIS CRESCENT, LEFT INTO SOMTSEU ROAD, RIGHT INTO PLAYFAIR, LEFT INTO KE MASINGA
ROAD, RIGHT INTO BOSCOMBE, ONTO MONTY NAICKER STREET, RIGHT INTO JOSEPH NDULI STREET, LEFT INTO DAVID WEBSTER STREET, RIGHT
INTO JULIUS NYERERE AVENUE, ONTO CENTENARY ROAD, LEFT INTO STEVE BIKO ROAD, LEFT INTO BOTANIC GARDENS ROAD, LEFT INTO KING DINIZULU, DROPPING OFF ALONG THE WAY.

RETURN: FROM KING DINIZULU ROAD, OPPOSITE BEREA CENTRE ONTO DR. PIXLEY KASEME, LEFT INTO GILLESPIE STREET, RIGHT INTO BOSCOMBE PLACE, PICKING UP AND DROPPING OFF ALONG THE WAY. LEFT INTO K.E MASINGA ROAD, RIGHT INTO PLAYFAIR ROAD, LEFT INTO SOMTSEU, RIGHT ROAD.

12.3 2206LS2206LS00142041 - RANK 112B BEREA ROAD TO 112A ADDINGTON HOSPITAL.

FROM RANK 112B IN BEREA ROAD (KING DINIZULU), PICK UP AND DROP OFF, RIGHT INTO PARK STREET PICK UP AND DROP OFF, RIGHT INTO ALEXANDER STREET, LEFT INTO ST ANDREWS STREET, STOP AT THE DESIGNATED STOP FOR PICK UPS AND DROP OFFS, LEFT INTO JOSEPH NDULL STREET, RIGHT INTO DR. PIXLEY KASEME DROP OFF AND PICK UP A LONG THE WAY, RIGHT INTO MAHATMA GHANDI ROAD, THEN LEFT BELL STREET LEFT INTO PRINCE STREET, RIGHT INTO SOUTH BEACH AVENUE, LEFT INTO ERSKINE TERRACE, ONTO RANK112A ADDINGTON HOSPITAL. PICK UP AND DROP OFF ALONG THE WAY

RETURN: FROM BANK 112A ON ERSKINE TERRACE ADDINGTON HOSPITAL. LEFT INTO RUTHERFORD STREET PICK AND DROP, RIGHT INTO GILLESPIE STREET PICK AND DROP, LEFT INTO DR. PIXLEY KASEME, LEFT INTO MAHATMA GHANDI, RIGHT INTO ANTON LEMBEDE, RIGHT INTO DILLUS NYERERE AVENUE, PICK UP AND DROP OFF, LEFT INTO M.L SULTAN, LEFT INTO STEVE BIKO, LEFT INTO BOTANIC GARDENS ROAD PICK UP AND DROP OFF, LEF INTO KING DINIZULU ROAD PICK UP AND DROP OFF OPPOSITE BEREA CENTRE ON BEREA ROAD (KING DINIZULU ROAD).

12.4 2206LS2206LS00142044 - RANK 112B BEREA ROAD TO RANK 112 BLUE LAGOON

2206LS2006LSU0142044 - HANK 112B BEHEA HOAD TO HANK 112BLUE LAGOUN
FROM RANK 112B IN BEREA ROAD (KING DINIZULU ROAD), PICK UP AND DROP OFF, RIGHT INTO PARK STREET PICK UP AND DROP OFF, RIGHT INTO
ALEXANDER STREET, LEFT INTO ST ANDREWS STOP AT THE DESIGNATED STOP FOR PICK UPS AND DROP OFFS, LEFT INTO JOSEPH NDULI STREET,
RIGHT INTO DR PIXLEY KASEME DROP OFF AND PICK UP ALONG THE WAY, LEFT INTO GILLESPIE STREET, RIGHT INTO BOSCOMBE PLACE, LEFT INTO
K.E. MASINGA ROAD, RIGHT INTO PLAYFAIR ROAD, LEFT INTO SOMTSEU ROAD, RIGHT INTO SOL HARRIS CRESCENT, RIGHT INTO SANDOWN ROAD,
LEFT INTO PLAYFAIR ROAD, RIGHT INTO ARGYLE ROAD, LEFT INTO SNELL PARADE, RIGHT INTO DESIGNATED STOP AT SUNCOAST CASINO, THEN RIGHT INTO SNELL PARADE, LEFT INTO RANK 112C.

RETURN
FROM RANK 112C ON SNELL PARADE, INTO SUNCOAST CASINO THE DESIGNATED STOP, PICK UP AND DROP OFF, LEFT INTO SNELL PARADE, RIGHT
INTO ARGYLE, LEFT INTO PLAYFAIR ROAD, RIGHT INTO SANDOWN ROAD, PICK UP AND DROP OFF, LEFT INTO SOL HARRIS CRESCENT LEFT INTO
SOMTSEU ROAD, RIGHT INTO PLAYFAIR, LEFT INTO K.E MASINGA ROAD, RIGHT INTO BOSCOMBE, LEFT INTO GILLESPIE STREET, RIGHT INTO
PLAYFAIR RIGHT INTO DR. PIXLEY KASEME ROAD, LEFT INTO MAHATMA GHANDI, RIGHT INTO ANTON LEMBEDE, LEFT INTO BROAD STREET, RIGHT
INTO ST ANDREWS STREET, STOP AT DESIGNATED STOP AREA, THEN LEFT INTO JOSEPH NDULI, LEFT INTO ANTON LEMBEDE STREET, RIGHT INTO JULIUS NYERERE AVENUE, RIGHT INTO DR. PIXLEY KASEME STREET, ONTO RANK112B.



LGKZNG13-2022-JUN **REGION: ALL**

1) Application Number: APP0141489

Applicant: TJ NKOSI ID NO. 8111075209087 Association: NOT AVAILABLE 3)

Existing Licence Holder: NOT APPLICABLE **ID NO.** NOT APPLICABLE 5)

Type of application: NEW OPERATING LICENCE

Vehicle Type: BUS

11) Region: AMAJUBA

2) Gazette Number: LGKZNG13-2022-JUN

Applicant Address: 4) P.O BOX 50284 OSIZWENI 2952

Existing Licence Holder Address: NOT APPLICABLE 6)

Operating Licence Number: NOTAVAILABLE 8)

1 X 36+ (SEATED) + 0 (STANDING) 10)

KZPRERC2867786 - FROM 26 HOUTKAPPER STREET AVIARY HILL, NEWCASTLE TO PRE-ARRANGED PICK-UP POINTS WITHIN THE PROVINCE OF KWAZULU NATAL AND RETURN.



LGKZNG13-2022-JUN

REGION: ALL

1) Application Number: APP0141483

3) Applicant: XP MBONAMBI ID NO. 7702125670087 Association: NOT AVAILABLE

5) Existing Licence Holder: NOT APPLICABLE ID NO. NOT APPLICABLE

7) Type of application: NEW OPERATING LICENCE

9) Vehicle Type: OTHER

11) Region: ETHEKWENI AND ILEMBE

2) Gazette Number: LGKZNG13-2022-JUN

4) Applicant Address: PO BOX 205 AMANZIMTOTI KWA-ZULU NATAL 4126

6) Existing Licence Holder Address:

8) Operating Licence Number: NOTAVAILABLE

10) 1 X 0 (SEATED)

12.1 KZPRERC2871069 - SCHOLARS AND THEIR PERSONAL EFFECTS:
NO.1205 BHEKULWANDLE AREA TO PLATT DRIVE PRIMARY SCHOOL
THE VEHICLE STARTS AT HOME FROM HOUSE NO.1205 BHEKULWANDLE AREA TURN LEFT TO WANDA CELE ROAD AND PROCEED STRAIGHT THEN,
TURN LEFT TO 83718 TRACK PROCEED STRAIGHT AND PICK UP 4 LEARNERS AT HOUSE NO.1302 PROCEED, PICK UP 3 LEARNERS AT HOUSE NO.1305
PROCEED STRAIGHT TO PICK UP 3 LEARNERS AT HOUSE NO.1310 THEN TURN LEFT PROCEED STRAIGHT TO PICK UP 4 LEARNERS AT HOUSE NO.1414
PROCEED STRAIGHT TO PICK UP 4 LEARNERS AT HOUSE NO.1418 PROCEED STRAIGHT AND PICK UP 4 LEARNERS AT HOUSE NO.1414
PROCEED STRAIGHT TO PICK UP 4 LEARNERS AT HOUSE NO.1418 PROCEED STRAIGHT AND PICK UP 4 LEARNERS AT HOUSE NO.1422, MAKE A UTURN TO WANDA CELE AND PROCEED STRAIGHT PASS XULU LIFESTYLE AND TURN RIGHT AND PASS SIVATHOKOZA PRIMARY SCHOOL, PROCEED
STRAIGHT THEN TURN RIGHT PROCEED STRAIGHT AND TURN LEFT PASS LIQUORZONE AND PROCEED STRAIGHT PASS CAR WASH
EPLANGWENI, TURN RIGHT PROCEED STRAIGHT AND TURN LEFT PASS LOTUS PARK AMMEN TEMPLE AND PROCEED STRAIGHT THEN LEFT TO JOIN
PLATT DRIVE, PROCEED STRAIGHT AND REACH PLATT DRIVE PRIMARY SCHOOL AND DROP OFF ALL LEARNERS.

I THEN RETURN HOME AND WAIT FOR SCHOOL DEPARTURE; I USE THE SAME ROUTE TO DROP OFF ALL LEARNERS AT THEIR RESPECTIVE HOMES.



LGKZNG13-2022-JUN

REGION: ALL

1) Application Number: APP0141484

Applicant: XP MBONAMBI ID NO. 7702125670087 Association: NOT AVAILABLE 3)

Existing Licence Holder: NOT APPLICABLE 5)

ID NO. NOT APPLICABLE

Type of application: NEW OPERATING LICENCE

Vehicle Type: OTHER 9)

11) Region: ETHEKWENI AND ILEMBE

Gazette Number: LGKZNG13-2022-JUN 2)

Applicant Address: 4) PO BOX 205 AMANZIMTOTI KWA-ZULU NATAL 4126

Existing Licence Holder Address: 6)

Operating Licence Number: NOTAVAILABLE 8)

10) 1 X 0 (SEATED)

KZPRERC2871020 - SCHOLARS AND THEIR PERSONAL EFFECTS:
NO.1205 BHEKULWANDLE AREA TO DURBAN SOUTH PRIMARY SCHOOL
THE VEHICLE STARTS AT HOME HOUSE NO.205 BHEKULWANDLE AREA TURN LEFT TO REEVED ROAD PROCEED STRAIGHT TURN LEFT AND PROCEED
STRAIGHT AND PICK UP 2 LEARNERS AT HOUSE NO.1218, PROCEED STRAIGHT TO PICK UP 1 LEARNER AT HOUSE NO.1218, PROCEED STRAIGHT AND
PICK UP 2 LEARNERS AT HOUSE NO.1222, PROCEED STRAIGHT PICK UP 1 LEARNER AT HOUSE NO.1228, TURN LEFT PICK UP 1 LEARNER AT HOUSE
NO.1235, CONTINUE PASS KINO HOME FORUM TURN RIGHT AND PROCEED STRAIGHT PASS SOUL'S KITCHEN AND PROCEED STRAIGHT TO JOIN
SCADOONE ROAD, PROCEED STRAIGHT AND TURN LEFT GO STRAIGHT PASS CHECKERS HYPER GALLERIA AND MCDONALDS AMANZIMTOTI DRIVETHEN AND PROCEED STRAIGHT TO JOIN M4 AND PROCEED STRAIGHT THEN TURN LEFT TO BLAMEY ROAD, PROCEED STRAIGHT AND TURN RIGHT
THEN PROCEED TURN RIGHT PROCEED THEN TURN RIGHT AGAIN AND PROCEED STRAIGHT AND LEFT THEN REACH DURBAN SOUTH PRIMARY
SCHOOL AND DROP OFF ALL LEARNERS. 12.1

ITHEN RETURN HOME AND WAIT FOR SCHOOL DEPARTURE; I USE THE SAME ROUTE TO DROP OFF ALL LEARNERS AT THEIR RESPECTIVE HOMES.



LGKZNG13-2022-JUN

REGION: ALL

1) Application Number: APP0141482

Applicant: XP MBONAMBI 3) ID NO. 7702125670087 Association: NOT AVAILABLE

Existing Licence Holder: NOT APPLICABLE 5) ID NO. NOT APPLICABLE

Type of application: NEW OPERATING LICENCE

Vehicle Type: OTHER 9)

11) Region: ETHEKWENI AND ILEMBE

Gazette Number: LGKZNG13-2022-JUN 2)

Applicant Address: 4) PO BOX 205 AMANZIMTOTI KWA-ZULU NATAL 4126

Existing Licence Holder Address: 6)

Operating Licence Number: NOTAVAILABLE 8)

10) 1 X 0 (SEATED)

12.1

KZPRERC2871118- SCHOLARS AND THEIR PERSONAL EFFECTS:
NO.1205 BHEKULWANDLE AREA TO ISIPINGO PRIMARY SCHOOL
THE VEHICLE STARTS AT HOME HOUSE NO.1205 BHEKULWANDLE AREA TURN LEFT TO LONGRES DRIVE PROCEED STRAIGHT TURN RIGHT TO.10383
STREET PROCEED STRAIGHT AND PICK UP 3 LEARNERS AT HOUSE NO.1308 PROCEED STRAIGHT PICK UP 4 LEARNERS AT HOUSE NO.1312 PROCEED
STRAIGHT TURN RIGHT PROCEED STRAIGHT AND PICK UP 3 LEARNERS AT HOUSE NO.1320 PROCEED STRAIGHT TURN RIGHT TO JOIN 510388
STREET PROCEED STRAIGHT AND PICK UP 3 LEARNERS AT HOUSE NO.1328 PROCEED STRAIGHT PICK UP 2 LEARNERS AT HOUSE NO.1328 U-TURN
TO LONGRES DRIVE PROCEED PASS QUAS PLECOMS (PTY) LTD PROCEED STRAIGHT PASS SUGAR SKY (PTY) LTD, UNERGY PROCEED TRAIGHT
TURN LEFT TO JOIN THOMAS HOLSTRAD STREET PROCEED STRAIGHT PASS KINGDOM PAINTS, BROKER SURE PROCEED PASS OBRIENWARE
PROCEED TURN RIGHT TO JOIN SCHOOL ROAD PASS GARY HORSES, GLOBAL CONTRACTING PROCEED TO JOIN WANDA CELE ROAD PROCEED TURN
RIGHT TO PROTEA ROAD PROCEED STRAIGHT TURN LEFT TO SAUNDERS AVENUE PROCEED STRAIGHT TURN RIGHT TO TULIP LANE PROCEED TO
JOIN DHALIA PLACE PROCEED AND REACH ISIPINGO PRIMARY SCHOOL AND DROP OFF ALL LEARNERS.

I THEN RETURN HOME AND WAIT FOR SCHOOL DEPARTURE; I USE THE SAME ROUTE TO DROP OFF ALL LEARNERS AT THEIR RESPECTIVE HOMES.



LGKZNG13-2022-JUN

REGION: ALL

1) Application Number: APP0141481

Applicant: XP MBONAMBI ID NO. 7702125670087 3) Association: NOT AVAILABLE

Existing Licence Holder: NOT APPLICABLE 5)

ID NO. NOT APPLICABLE

Type of application: NEW OPERATING LICENCE

Vehicle Type: OTHER

11) Region: ETHEKWENI AND ILEMBE

Gazette Number: LGKZNG13-2022-JUN 2)

Applicant Address: 4) **PO BOX 205** AMANZIMTOTI KWA-ZULU NATAL 4126

Existing Licence Holder Address: 6)

Operating Licence Number: NOTAVAILABLE 8)

10) 1 X 0 (SEATED)

KZPRERC2871167 - SCHOLARS AND THEIR PERSONAL EFFECTS:
NO.1205 BHEKULWANDLE AREA TO HLENGISIZWE JUNIOR PRIMARY SCHOOL
THE VEHICLE START AT HOME HOUSE NO.1205 BHEKULWANDLE AREA WITH2 LEARNERS, TURN LEFT TO M37 PROCEED STRAIGHT AND TURN RIGHT
TO REEVES ROAD PROCEED STRAIGHT AND PICK UP 3 LEARNERS AT HOUSE NO.1108 PROCEED STRAIGHT TO PICK UP 4 LEARNERS AT HOUSE
NO.1111 PROCEED STRAIGHT AND TURN LEFT AND PROCEED STRAIGHT PICK UP3 LEARNERS AT HOUSE NO.1121, PROCEED STRAIGHT AND PICK UP
5 LEARNERS AT HOUSE NO.1130 AND PROCEED STRAIGHT TO PICK UP 5 LEARNERS AT HOUSE NO.1135 TURN LEFT PROCEED STRAIGHT PASS
NEWENYA MSOMI PRIMARY SCHOOL AND PROCEED STRAIGHT PASS SCANDA NICE TUCKSHOP TURN LEFT AND PROCEED STRAIGHT PASS
NHLANHLA PANEL BEATER PROCEED STRAIGHT PASS SIBONGINDLELA HIGH SCHOOL, TURN LEFT TO JOIN M3, PROCEED STRAIGHT PASS GRANDPA
TUCKSHOP PROCEED PASS MASUKU PRIMARY SCHOOL PROCEED STRAIGHT, THEN TURN RIGHT TO JOIN 90058 STREET PROCEED AND REACH
HLENGISIZWE JUNIOR PRIMARY SCHOOL AND DROP OFF ALL LEARNERS. 12.1



LGKZNG13-2022-JUN

REGION: ALL

Application Number: APP0141499 1)

> Applicant: NS DHLADHLA ID NO. 6301270474089 Association: NOT AVAILABLE

Existing Licence Holder: NOT APPLICABLE ID NO. NOT APPLICABLE 5)

Type of application: NEW OPERATING LICENCE

Vehicle Type: OTHER

3)

Region: KING CETSHWAYO 11)

Gazette Number: LGKZNG13-2022-JUN 2)

Applicant Address: 4) WARD 12 MANDLANKALA RESERVE **ESIKHAWINI** 3887

Existing Licence Holder Address: NOT APPLICABLE 6)

Operating Licence Number: NOTAVAILABLE 8)

1 X 0 (SEATED) 10)

Region: KING CETSHWAYO

KZPRERC2870824 - SCHOLARS AND THEIR PERSONAL EFFECTS:
DHLADHLA RESIDENCE, 10 MANDLANKALA RESERVE TO FLORATON PRIMARY SCHOOL
STARTING POINT DHLADHLA RESIDENCE, 10 MANDLANKALA RESERVE TO FLORATON PRIMARY SCHOOL
STARTING POINT DHLADHLA RESIDENCE, 10 MANDLANKALA RESERVE, TURN LEFT TO JOIN P106 ROAD THEN PROCEED STRAIGHT ONTO MDLEBE
MPUMA ROAD, TURN RIGHT ONTO UMNYEZANE STREET, TURN RIGHT ONTO MHLALANKOSI STREET, PROCEED AND STOP A*5570 MHLALANKOSI
STREET AND PICK UP 2 LEARNERS MAKE A U-TURN AND PROCEED TO TURN LEFT ONTO UMNYEZANE STREET, CONTINUE TO TURN RIGHT ONTO MISMITH ROAD
MPROCEED AND STOP A*5373 MSIMISHITH ROAD AND PICK UP 4 LEARNERS, PROCEED STRAIGHT TURN RIGHT ONTO MSIMISHH ROAD,
PROCEED AND STOP A*5373 MSIMISHITH ROAD AND PICK UP 4 LEARNERS, PROCEED STRAIGHT TURN RIGHT ONTO SIBHUBHU STREET CONTINUE
STRAIGHT THEN TURN RIGHT ONTO MITHINUTY STREET, PROCEED AND STOP A*12729 MTHIMUNYE STREET AND PICK UP 2 LEARNERS, MAKE A UTURN AND PROCEED TO TURN RIGHT ONTO MISMIGUE STREET THEN TURN LEFT ONTO MANAMED ROAD THE TURN RIGHT ONTO MUSE MPUMA
ROAD, CONTINUE STRAIGHT THEN TURN RIGHT ONTO INICIDIUS STREET THEN TURN LEFT ONTO MANAMED ROAD THE TURN RIGHT ONTO MUSE MPUMA
ROAD, CONTINUE STRAIGHT THEN TURN RIGHT ONTO INICIDIUS STREET, END THEN TURN LEFT ONTO THOKOCAN STREET THEN TURN LEFT
ONTO UKLEBE ROAD, PROCEED THEN TURN LEFT ONTO INICIDIUS STREET, PROCEED AND TURN LEFT ONTO INGOQUANTETHE STREET, PROCEED AND
STOP AT660 UNOGOLANTETHE STREET AND PICK UP 2 LEARNERS, PROCEED AND TURN LEFT ONTO INDICIDIUS STREET THEN TURN RIGHT ONTO MEDICE THEN TURN RIGHT
ONTO UKLEBE ROAD THEN TURN LEFT ONTO THOKOCAN STREET THEN TURN RIGHT ONTO MEDICE STRAIGHT AND TURN LEFT ONTO MID MEDIC STRAIGHT AND TURN LEFT ONTO MID MEDIC STRAIGHT AND TURN LEFT ONTO MID MEDIC STRAIGHT AND TURN RIGHT ONTO MID MID STREET, THEN TURN RIGHT ONTO MID MID STRAIGHT MID AND AND PICK UP 2 LEARNERS, PROCEED STRAIGHT AND TURN RIGHT ONTO DINKWALD STREET. THEN TURN RIGHT ONTO
MHLATHALANDA STREET, CONTINUE STRAIGHT AND TURN RIGHT ONTO MANAMED



LGKZNG13-2022-JUN

REGION: ALL

Application Number: APP0141502 1)

Applicant: H BIYELA 3) ID NO. 8311140759088 Association: NOT AVAILABLE

Existing Licence Holder: NOT APPLICABLE ID NO. NOT APPLICABLE 5)

Type of application: NEW OPERATING LICENCE 7)

Vehicle Type: OTHER

11) Region: KING CETSHWAYO

Gazette Number: LGKZNG13-2022-JUN 2)

Applicant Address: 4) P O BOX 1218 ESIKHAWINI 3887

Existing Licence Holder Address: NOT APPLICABLE 6)

Operating Licence Number: NOTAVAILABLE 8)

1 X 0 (SEATED) 10)

IXZPRERC2870775 - SCHOLARS AND THEIR PERSONAL EFFECTS:
BIYELA HOME, NSIMBINI RESERVE AREA TO IMIZIKAYIFANI PRIMARY SCHOOL
THE VEHICLE STARTS AT BIYELA HOME, NSIMBINI RESERVE AREA WITH LEARNERS, PROCEED TO TURN RIGHT ONTO UNNAMED ROAD THEN TURN
RIGHT AND PROCEED TO MKHIZE RESIDENCE PICK UP 2 LEARNERS, MAKE A U-TURN AND CONTINUE STRAIGHT, TURN RIGHT AND CONTINUE
STRAIGHT TURN LEFT TO JOIN MOILEBE NTSHONA ROAD THEN PROCEED STRAIGHT, TURN LEFT ONTO UNNAMED ROAD THEN TURN LEFT AND
PROCEED TO NKWANYANA RESIDENCE PICK UP 2 LEARNERS, MAKE A U-TURN AND CONTINUE, TURN LEFT STILL ON THE UNNAMED ROAD PROCEED
STRAIGHT TO MHLONGO RESIDENCE PICK UP 2 LEARNERS, CONTINUE STRAIGHT, TURN LEFT STILL ON THE UNNAMED ROAD PROCEED
STRAIGHT TO MHLONGO RESIDENCE PICK UP 2 LEARNERS, CONTINUE STRAIGHT TO MAGAGULA RESIDENCE AND PICK UP 1 LEARNER, MAKE A UTURN AND CONTINUE STRAIGHT THEN TURN LEFT ONTO MOILEBE NTSHONA ROAD, CONTINUE STRAIGHT THEN RIGHT ONTO UNNAMED ROAD,
PROCEED STRAIGHT, PASS ESIKHALENI MALL, AT THE T-JUNCTION TURN LEFT ONTO MDLEBE MPUMA ROAD, CONTINUE STRAIGHT THEN TURN RIGHT
ONTO UNNAMED ROAD AND PROCEED STRAIGHT TOWARDS KWA-NDAYA RESERVE AT THE FOUR WAY STOP TURN LEFT ONTO 557 ROAD AND
STOP AT DLAMINI RESIDENCE, PICK UP 2 LEARNERS, MAKE A U-TURN AND PROCEED TO MBONAMBI RESIDENCE PICK UP 2 LEARNERS, CONTINUE STRAIGHT AND
STOP AT DLAMINI RESIDENCE, PICK UP 2 LEARNERS, MAKE A U-TURN AN PROCEED STRAIGHT, TURN RIGHT ONTO 537 ROAD, PROCEED TO MNCUBE
RESIDENCE, PICK UP 1 LEARNER, PROCEED STRAIGHT THEN TURN LEFT ONTO
MOLEBE MPUMA ROAD, CONTINUE STRAIGHT THEN TURN LEFT ONTO
MOLEBE MPUMA ROAD, CONTINUE STRAIGHT THEN TURN LEFT ONTO
MOLEBE MPUMA ROAD, CONTINUE STRAIGHT THEN TURN LEFT ONTO
MOLEBE MPUMA ROAD, CONTINUE STRAIGHT THEN TURN LEFT ONTO
MOLEBE MPUMA ROAD, CONTINUE STRAIGHT THEN TURN LEFT ONTO
MOLEBE MPUMA ROAD, CONTINUE STRAIGHT THEN TURN LEFT ONTO
MOLEBE MPUMA ROAD, CONTINUE STRAIGHT THEN TURN LEFT ONTO
MOLEBE MPUMA ROAD, CONTINUE STRAIGHT THEN TURN LEFT ONTO



LGKZNG13-2022-JUN

REGION: ALL

Application Number: APP0141503 1)

Applicant: MA PHAKATHI 3) ID NO. 5109295365088 Association: NOT AVAILABLE

Existing Licence Holder: NOT APPLICABLE ID NO. NOT APPLICABLE 5)

Type of application: NEW OPERATING LICENCE

Vehicle Type: OTHER

Region: KING CETSHWAYO 11)

Gazette Number: LGKZNG13-2022-JUN 2)

Applicant Address: 4) WARD 12 MANDLANKALA RESERVE ESIKHAWINI 3887

Existing Licence Holder Address: NOT APPLICABLE 6)

Operating Licence Number: NOTAVAILABLE 8)

1 X 0 (SEATED) 10)

Region: KING CETSHWAYO

KZPRERC2870726 - SCHOLARS AND THEIR PERSONAL EFFECTS:
PHAKATHI RESIDENCE, 10 MANDLANKALA RESERVE TO RICHARDIA PRIMARY SCHOOL
STARTING POINT PHAKATHI RESIDENCE 10 MANDLANKALA RESERVE, TURN LEFT TO JOIN P106 ROAD THEN PROCEED STRAIGHT, TURN RIGHT ONTO
MDLEBE NTSHONA ROAD, THEN TURN LEFT ONTO UZAVOLO STREET, THEN TURN LEFT ONTO MITHURSULU STREET, CONTINUE STRAIGHT THEN
TURN RIGHT ONTO UMILAKUVA STREET AND STOP A72088 UMHALAKUVA STREET AND PICK UP2 LEARNERS, MAKE A U-TURN AND PROCEED TO TURN
LEFT ONTO MITHURSULU STREET CONTINUE THEN TURN LEFT ONTO UZAVOLO STREET, PROCEED STRAIGHT THEN TURN LEFT ONTO MISSINS
STREET CONTINUE STRAIGHT TURN LEFT ONTO UMYEZANE STREET, PROCEED STRAIGHT THEN TURN LEFT ONTO MISSINS
STREET CONTINUE STRAIGHT TURN LEFT ONTO UMYEZANE STREET, PROCEED STRAIGHT THEN TURN RIGHT ONTO MASHWID ISTREET CONTINUE STRAIGHT
THEN TURN LEFT ONTO UMNYEZANE STREET, PROCEED STRAIGHT THEN TURN RIGHT ONTO MASHWID STREET CONTINUE STRAIGHT
THEN TURN LEFT ONTO UMNYEZANE STREET, PROCEED STRAIGHT THEN TURN RIGHT ONTO MGANU STREET, PROCEED STRAIGHT
TO TURN RIGHT ONTO SIBHUBHU STREET CONTINUE STRAIGHT THEN TURN RIGHT ONTO MGANU STREET, PROCEED AND STOP A72722

MITHIMUNYE STREET AND PICK UP 2 LEARNERS, PROCEED TO TURN RIGHT ONTO MIGHT NOTO MITHIMUNYE STREET, PROCEED AND STOP A72722

MITHIMUNYE STREET AND PICK UP 2 LEARNERS, PROCEED TO TURN RIGHT ONTO MIGHT ONTO MICH TURN LEFT ONTO UNIAMBED ROAD THEN
TURN RIGHT ONTO MOLEBE MEUMA ROAD, CONTINUE STRAIGHT THEN TURN RIGHT ONTO INTOKOZO STREET, CONTINUE THEN TURN RIGHT ONTO
THOKOZANI STREET THEN TURN RIGHT ONTO MKHANYAKUDE STREET, PROCEED AND TURN LEFT ONTO MICH MICH STREET, PROCEED AND
STOP AT 1823 EMTHONJEN ISTREET AND PICK UP 3 LEARNERS, PROCEED AND TURN LEFT ONTO MICH STREET, PROCEED STRAIGHT
THEN TURN RIGHT AND TURN RIGHT ONTO MOLEBE MITH RIGHT ONTO MICH STRAIGHT AND TURN RIGHT ONTO INPALA STREET,
PROCEED STRAIGHT THEN TURN RIGHT ONTO MOLEBE MITHUR RIGHT ONTO MICH AND TURN RIGHT ONTO MAND STREET.
CONTINUE THEN TURN LEFT ONTO INNOME. STREET, PROCEE



LGKZNG13-2022-JUN REGION: ALL

1)	Application Number: APP0141515	2)	Gazette Number: LGKZNG13-2022-JUN
3)	Applicant: SG SHANGE ID NO. 8807095520086 Association: RICHARDS BAY TAXI ASSOCIATION	4)	Applicant Address: PO BOX 71170 RICHARDS BAY 3900
5)	Existing Licence Holder: BD ZONDE ID NO. 6210105760085	6)	Existing Licence Holder Address: PO BOX 2110 EMPANGENI KWA ZULU NATAL KWA-ZULU NATAL 3880
7)	Type of application: DECEASED TRANSFER AND NEW OPERATING LICENCE	8)	Operating Licence Number: LGKZN0703000300
9)	Vehicle Type: MINIBUS	10)	1 X 15 (SEATED) + 0 (STANDING)
11)	Region: KING CETSHWAYO		
12.1	2207W32207W000051543 - RICHARDS BAY TO BRACKENHAM FROM RICHARDSBAY TAXI RANK, JOIN WEST CENTRAL ARTERIAL, PROCEED TO THE LEFT, JOINING B4, ENTERING VELDENVLEI, PASS VERBAN, OFFLOAD PASSENGERS, PASSING WILDENWEIDE, USING ANTELOPE ALLEY, OFFLOAD PASSENGERS, ENTER BRACKENHAM, VIA FIBROS, OFFLOAD AND LOAD PASSENGERS THEN BACK TO THE RICHARDSBAY TAXI RANK.		
12.2	2207W32207XJ00051536 - RICHARDSBAY TO EMPANGENI FROM RICHARDSBAY TAXI RANK, ENTERING WEST CENTRAL ARTERIAL, PROCEEDING TO THE JOHN ROSS PARKWAY UNTIL TURNING ON THE LEFT OF THE ROBOT USING TURNER ROAD UNTIL ENTERING EMPANGENI STATION TAXI RANK, OFFLOAD AND LOAD PASSENGERS, TAKE UP TURNER ROAD, GOING TO EMPANGENI A RANK USING R94 IF GOING TO THE RANK AT OK BAZAAR AND LOAD, THEN GO BACK TO THE RICHARDSBAY RANK.		
12.3	2207W32206LS10051537 - RICHARDSBAY TO DURBAN FROM RICHARDSBAY RANK JOIN WEST ARTERIAL, PROCEED WITH THE SAME ROAD TO JOHN ROSS PARKWAY, JOIN IT ON THE RIGHT SIDE, STRAIGHT, TURN LEFT, AT THE ROBOT ENTER 12, PROCEED ALONG N2 AND PASS BALLITO, PROCEED TO DURBAN, TURN LEFT TO UMNGENI ROAD AND PROCEED TO DURBAN STATION RANK, OFFLOAD PASSENGERS AND RETURN TO RICHARDSBAY.		
12.4	2207W32206YH10051538 - RICHARDSBAY TO NONGOMA VIA ULUNDI FROM RICHARDSBAY RANK JOINING WEST CENTRAL ARTERIAL, CARRY ON WITH THE SAME ROAD, JOINING JOHN ROSS PARKWAY, PROCEED UNTIL JOINING WITH R34, JOIN R66 AT NDUNDULU MOUNTAIN, TURN RIGHT AT 186, PROCEED STRAIGHT UNTIL REACHING ULUNDI TURN OFF, STRAIGHT UNTIL REACHING MASHONA TURN-OFF, ARRIVING AT NONGOMA TOWN / VILLAGE, OFFLOAD AND LOAD PASSENGERS, RETURN TO RICHARDSBAY RANK.		
12.5	2207W322074410051539 - RICHARDSBAY TO MTUBATUBA FROM RICHARDSBAY RANK ENTERING AT WEST CENTRAL ARTERIAL, TAKE 184, JOINING N2, STRAIGHT TO MTUBA, PASS KWAMBONAMBI TURN OFF, CARRY ON WITH N2, TURNING TO R618 TO R618 TO MTUBATUBA TAXI RANK OFF LOAD, LOAD AND RETURN ALONG THE FORWARD ROUTE IN REVERSE.		
12.6	2207W322077Z10051540 - RICHARDS BAY TO MKUZE FROM RICHARDSBAY RANK ENTERING WEST CENTRAL ARTERIAL, TURNINI ENTERING N2, PROCEED STRAIGHT TO MKUZE TAXI RANK OFF LOAD, LOAL		
12.7	2207W32207W200051541 - RICHARDS BAY TO MEERENSEE FROM RICHARDSBAY RANK, ENTER WEST CENTRAL ARTERIAL, TURN RIGH JOHN ROSS PARKWAY, PROCEED WITH THE SAME ROAD, PASS SMALLROA MEERENSEE SUBURB, PASS ROAD LIKE PIENKIE POOL, CRAYFISH CREEK, MEERENSEE STOP & RETURN	NDS, E.G	i. BAYVIEW, BOULEVARD ENTERING THE BEACH, THEN ENTER
12.8	2207W32207W100051542 - RICHARDS BAY TO AQUADENE RICHARDSBAY TAXI RANK TO WEST CENTRAL ARTERIAL, PROCEED LEFT T ARCURUS ANCHOR STREET, ENTER INSIDE AQUADENE SUBURB, OFFLOAD		

2)

4)

6)

8)

10)



GAZETTE

LGKZNG13-2022-JUN

REGION: ALL

Gazette Number: LGKZNG13-2022-JUN

Existing Licence Holder Address: NOT APPLICABLE

1 X 15 (SEATED) + 0 (STANDING)

Operating Licence Number: NOTAVAILABLE

Applicant Address:

3 SPOON AVENUE

232 UMLAZI

4066

Application Number: APP0141517 1)

Applicant: NP GOBONGO 3) ID NO. 6411090677082

Association: DURBAN LINER TAXI ASSOCIATION

Existing Licence Holder: NOT APPLICABLE **ID NO.** NOT APPLICABLE 5)

Type of application: NEW OPERATING LICENCE 7)

Vehicle Type: MINIBUS 9)

12.1

- Region: DURBAN CENTRAL 11)
- 21004R21004R00047273 DURBAN METRO TO REDHILL POST OFFICE DURBAN TO REDHILL VIA ALICE STREET, RUSSEL STREET, UMGENI ROAD 12.2 21004B21004B00047274 - DURBAN METRO TO BEDHILL POST OFFICE
- DURBAN TO REDHILL VIA ALICE STREET, RUSSEL STREET, UMGENI ROAD
- DURBAN TO REDHILL VIA ALICE STREET, RUSSEL STREET, MINGEN HOAD

 21004R21004R00047999 FROM THEATRE LANE, RANK NO.82 WEST STREET LEFT INTO RUSSELL STREET RIGHT INTO ALICE STREET, LEFT INTO
 ALBERT STREET INTO UMGENI ROAD, INTO NORTH COAST ROAD RIGHT INTO OLD NORTH COAST ROAD TO RED HILL POST OFFICE PICK UP AND
 DROP OFF AND RETURN ALONG NORTH COAST ROAD, UMNGENI ROAD, SOLDIERS WAY RIGHT INTO QUEEN STREET RIGHT INTO RUSSELL STREET,
 LEFT INTO LEOPOLD STREET, RIGHT TO WARMVICK AVENUE, RIGHT INTO ALICE STREET, RIGHT INTO ALICE STREET, INTO BROOK STREET, RIGHT INTO THEATRE LANE AND PROCEED TO THE RANK 82.CONDITIONS: 1. PASSENGERS MAY BE PICKED UP AND/OR SET
 DOWN ONLY AT DESIGNATED TAXI RANKS OR TAXI STOPS, WHICH SHALL EXCLUDE BUS STOPS.2. ENTRY OR RANKING ON PRIVATE PROPERTY IS NO
 PERMITTED WITHOUT THE WRITTEN PERMISSION OF THE LANDLORD, COPY OF WHICH MUST BE SUPPLIED TO THE BOARD.3. WITHOUT HAVING
 ENTERED INTO AN AGREEMENT WITH OTHER OPERATORS ON A COMMON ROUTE, AS CONTEMPLATED BY SECTION 88 (2) (B) OF ACT 22 OF 2000, THE
 PICKING UP OR SETTING OF PASSENGERS ON SUCH ROUTE IS NOT PERMITTED. A COPY OF SUCH AGREEMENT MUST BE SUPPLIED TO THE BOARD.
 4. AT RANKS, WHETHER ON -STREET OR ON-STREET, ONLY THE TAXIS THAT CAN BE ACCOMODATED IN THE DEMARCATED AREA MAY OCCUPY THE
 RANK, EXCESS VEHICLES MUST HOLD ELSEWHERE AT DESIGNATED HOLDING AREAS. 12.3
- 2206.S2206LS00147581 DURBAN LINER
 FROM THEATRE LANE, RANK NO. 82 WEST STREET, LEFT INTO RUSSELL STREET, RIGHT INTO ALICE STREET, LEFT INTO ALBERT STREET INTO
 UMGENI ROAD, NO PICKING UP OF PASSENGERS, INTO NORTH COAST ROAD, RIGHT INTO OLD NORTH COAST ROAD TO RED HILL POST OFFICE, NO
 PICKING UP OF PASSENGERS AND RETURN ALONG NORTH COAST ROAD, UMGENI ROAD, SOLDIERS WAY, RIGHT INTO QUEEN STREET, RIGHT INTO
 RUSSELL STREET, LEFT INTO LEOPOLD STREET, RIGHT INTO WARWICK AVENUE, RIGHT INTO ALICE STREET, RIGHT INTO MARKET ROAD, LEFT INTO 12.4 WEST STREET, LEFT INTO BROOK STREET, RIGHT INTO THEATRE LANE AND PROCEED TO RANK82.
- 220BHH2206LP00198925 THEATRE LANE TO MAYDON WHARF FROM THEATRE LANE (RANK 82)INTO DR PIXLEY KA SEME STREET(WEST STREET) THEN LEFT INTO JOSEPH NDULI STREET(RUSSEL STREET). PROCEED ALONG JOSEPH NDULI STREET THEN LEFT INTO JULIUS NYERERE AVE (WARWICK AVE)THEN LEFT INTO MARKET ROAD. RIGHT INTO KHUZIMPI SHEZI ROAD (WILLIAMS ROAD). TURN INTO TOMATO HALL TO PICK UP PASSENGERS. 12.5

FROM TOMATO HALL IN MARKET ROAD TURN LEFT INTO DR PIXLEY KA SEME ROAD. TURN RIGHT INTO KHUZIMPI SHEZI ROAD. AT THE SECOND SET OF ROBOTS TURN RIGHT AND PROCEED TOWARDS MARGARET MNCADI AVENUE. AT THE ROBOTS UNDER THE M SOUTHERN FREEWAY TURN RIGHT INTO MAYDON ROAD. PROCEED ALONG THIS ROAD AND AT THE SPLIT JUNCTION PROCEED ALONG JOHNSTONE ROAD AND TURN RIGHT INTO CRABTREE ROAD. PROCEED ALONG THIS ROAD AND AT THE INTERSECTION OF SOUTH COAST ROAD A ND SOLOMON MAHLANGU DRIVE TURN RIGHT

12.6 220BHH220BHI00198922 - THEATRE LANE TO SETTLERS'S NURSES HOME (HUTCHINISON ROAD).

A. FROM THEATRE LANE (RANK 82)INTO DR PIXLEY KA SEME STREET WEST STREET THEN LEFT INTO JOSEPH NDULI STREET
(RUSSELSTREET). PROCEED ALONG JOSEPH NDULI STREET THEN LEFT INTO JULIUS NYERERE AVE(WARWICK AVE). THEN LEFT INTO MARKET ROAD.
RIGHT INTO KHUZIMPI SHEZI ROAD(WILLIAMS ROAD). TURN INTO TOMATO HALL TO PICK UP PASSENGERS. FROM TOMATO HALL IN MARKET ROAD.
TURN LEFT INTO DR PIXLEY KA SEME STREET. AT THE FIRST SET OF ROBOTS, TURN RIGHT INTO KHUZIMPI SHEZI ROAD. PROCEED ALONG KHUZIMPI SHEZI ROAD. PROCEED ALONG KHUZIMPI SHEZI ROAD. PROCEED ALONG THIS ROAD AND TURN INTO FARIMOND ROAD. GOD. PROCEED ALONG KHUZIMPI SHEZI ROAD. THE STOP STREET TURN LEFT INTO BARTLE ROAD. THEN TURN RIGHT INTO DIRK LYS STREET. PROCEED ALONG THIS ROAD WHICH TURNS INTO HUTCHINSON ROAD INTO SETGTLER'S NURSES HOME. AT THIS ROINT, MAKE A TURN AND RETURN. AS YOU GO DOWN HILLIER ROAD TURN LEFT AT THE ROBOTS INTO UMBILO ROAD. PROCEED ALONG UMBILO ROAD WHICH SPLITS INTO TWO FURTHER DOWN.TAKE THE MAPHALALA STREET, (GALE STREET) ROUTE AND PROCEED ALONG MAGWAZA MAPHALALA STREET INTO JULIUS NYERERE AVE (WARWICK AVE) PROCEED ALONG JULIUS NYERERE AVE AND AT THE SET OF ROBOT UNDER THE FREEWAY BRIDGES, TURN RIGHT INTO JOHANNES NKOSI STREET AND TURN RIGHT INTO GUEEN STREET. PROCEED ALONG QUEEN STREET AND TURN RIGHT INTO SOLDIERS WAY PROCEED ALONG SOLDIERS WAY AND TURN RIGHT INTO JULIUS NYERERE AVE. PROCEED ALONG QUEEN STREET AND TURN RIGHT INTO JOSEPH NDULI STREET. AT THE SET OF ROBOTS TURN LEFT INTO JULIUS NYERERE AVE. PROCEED ALONG HIS ROAD. AT THI FIRST SET OF ROBOTS, TURN LEFT INTO DACK HIT INTO DAC FIRST SET OF ROBOTS, TURN LEFT AND BACK INTO THEATRE LANE

12.7 220BHH220BHJ00198923 - FROM THEATRE LANE TO S.J SMITH HOSTEL (WEMA).

FROM THEATRE ALNE (RANK 28) INTO DR PIXLEY KA SEME STREET (WEST STREET). THEN LEFT INTO JOSEPH NDULI STREET (RUSSEL STREET). PROCEED ALONG JOSEPH NDULI STREET THEN LEFT INTO JULIUS NYERERE AVE (WARWICK AVE). THEN LEFT INTO MARKET ROAD. RIGHT INTO KHUZIMPI SHEZI ROAD (WARWICK ROAD) TURN INTO TOMATO HALL TO PICK UP PASSENGERS.

FROM TOMATO HALL IN MARKET ROAD TURN LEFT INTO DR PIXLEY KA SEME ROAD.AT THE ROBOTS TURN RIGHT INTO KHUZIMPI SHEZI
ROAD.PROCEED ALONG THIS ROAD INTO SYDNEY ROAD. TURN LEFT INTO SARNIA ROAD.PROCEED ALONG THIS ROUTE TO JOIN SOLOMON
MAHLANGU DRIVE(EDWIN SWALES DRIVE MYE), AT THE FIRST SET OF ROBOTS TURN RIGHT INTO SOUTH COAST ROAD.PROCEED ALONG SOUTH
COAST ROAD INTO CLAIWOOD THEN INTO MOBENIALONG SOUTH COAST ROAD YOU'LL COME TO AN ENGEN JABULA SERVICE STATION ON THE RIGHT, AT THIS POINT, MAKE A U TURN AND RETURN BACK



LGKZNG13-2022-JUN REGION: ALL

12.8 220BHH220BHL00198924 - THEATRE LANE TO UMHLATHUZANA.

FROM THEATRE LANE (RANK 82)INTO DR PIXLEY KA SEME STREET (WET STREET) THEN LEFT INTO JOSEPH NDULI STREET (RUSSEL STREET) PROCEED ALONG JOSEPH NDULI STREET THEN LEFT INTO JULIUS NYERERE AVE (WARWICK AVE). THEN LEFT INTO MARKET ROAD RIGHT INTO KHUZIMPI SHEZI ROAD (WILLIAMS ROAD) TURN INTO TOMATO HALL TO PICK UP PASSENGERS.

FROM TOMATO HALL IN MARKET ROAD TURN LEFT IN TO DR PIXLEY KA SEME ROAD. PROCEED ALONG THIS ROAD AND TURN RIGHT INTO PARK STREET, PROCEED ALONG PARK STREET AND TURN RIGT INTO THE CHIEF ALBERT LUTHULI SOUTHERN FREEWAY (M) PROCEED ALONG THIS ROAD AND TAKE THE SOLOMON MAHLANGU DRIVE (MTW). AT THE SET OF ROBOTS TURN LEFT INTO SOUTH COAST ROAD. PROCEED ALONG SOUTH COAST ROAD INTO CLAIRWOOD. WHEN IN CLAIRWOOD MAKE A U TURN AT THE INTERSECTION OF SOUTH COAST ROAD AND BLAMEY ROAD AND TURN BACK. PROCEED ALONG SOUTH COAST ROAD AND TURN LEFT INTO SEAWARD ROAD. PICK UP PASSENGERS AND PROCEED ALONG THIS ROAD WHICH TURNS INTO UMHLATUZANA ROAD. PROCEED ALONG UMHLATUZANA ROAD AND TURN LEFT INTO HARDEN ROAD. PROCEED ALONG THIS ROAD WHICH TURNS INTO UMHLATUZANA ROAD. PROCEED ALONG BACK INTO UMHLATHUZANA ROAD. PROCEED TO DROP OFF PASSENGERS AT CO, POUND ROAD AND TURN LEFT INTO HARDEN ROAD. PROCEED ALONG THIS ROAD BACK INTO UMHLATHUZANA ROAD. PROCEED TO DROP OFF PASSENGERS AT CO, POUND ROAD AND TURN TO CONTINUE ALONG THIS ROUTE TOWARDS DEEPDALED ROAD AT DEEPDALE ROAD MAKE A U TURN AND RETURN BACK.



LGKZNG13-2022-JUN

REGION: ALL

1) Application Number: APP0141524

3) Applicant: N CHILIZA ID NO. 8003145414088

Association: ZAMUKUTHULA TAXI ASSOCIATION

5) Existing Licence Holder: NOT APPLICABLE

ID NO. NOT APPLICABLE

7) Type of application: NEW OPERATING LICENCE

11) Region: UGU-OGWINI

9) Vehicle Type: MINIBUS

2) Gazette Number: LGKZNG13-2022-JUN

Applicant Address: PO BOX 62828 PORT SHEPSTONE

4240

6) Existing Licence Holder Address:

NOT APPLICABLE

8) Operating Licence Number: NOTAVAILABLE

10) 1 X 15 (SEATED) + 0 (STANDING)

12.1 2100HE2100HE00142971 - ASSISI TO PORT SHEPSTONE

FROM ASSISI TAXI RANK, TURN LEFT ONTO ST FAITHS ROAD PROCEED ALONG ST FAITHS ROAD TOWARDS PORT SHEPSTONE, TURN RIGHT ONTO BOSTON DRIFT ROAD CROSS UMZIMKHULU RIVER, TURN LEFT TO KOIN UMZIMKHULU SUGAR MILL ROAD TOWARDS PORT SHEPSTONE TAXI AN BACK.STOPPING POINTS:FROM ASSISI TAXI RANK MGOLOMI TURN LEFT ONTO ST FAITHS ROAD, PICKING UP AND DROPPING OF PASSENGERS IN THE FOLLOWING AREAS: ASSISI, MANGQUZUKA SCHOOL, KWAMAVUNGUZA, CHIEF ROAD, MPAKAMENI, KWA MCHUNU, VUSHABA, GREENSIDE ESILENGENI, MPONGWANE ZULU, STINI, SHESHIAS, MAKHOWENI, TURN LEFT MASIDAWANE, LOUISIANA, THANELLA, EBRIDGINI, ESIBHANANENI, EZIMBALINI, PORT SHEPSTONE, AN BACK.ALTERNATIVE: ASSISI TAXI RANK TO PORT SHEPSTONE VIA MARBURGFROM ASSISI TAXI RANK, TURN LEFT ONTO ST FAITHS ROAD PROCEED ALONG WITH ST FAITHS ROAD TOWARDS PORT SHEPSTONE, TUN RIGHT ONTO BOSTON DRIFT ACROSS UMZIMKHULU RIVER TURN RIGHT TO JOIN UMZIMKHULU SUGAR MILL ROAD TOWARDS MARBURG, TURN LEFT ONTO P MAIN HARRING ROAD, PROCEED TOWARDS PORT SHEPSTONE, TURN LEFT PASS BYTE GARAGE, TAJ HOTEL, TURN LEFT ONTO PORT SHEPSTONE TAXI RANK AND BACK.STOPPING POINTS:FROM ASSISI TAXI RANK MGOLOMI TURN LEFT ONTO ST FAITHS ROAD, PICKING UP AND DROPPING OF PASSENGERS IN THE FOLLOWING AREAS: ASSISI, MANGQUZUKA SCHOOL, KWAMAVUNGUZA, CHIEF ROAD, MPAKAMENI, KWA MCHUNU, VUSHABA, GREENSIDE ESILENGENI, MPONGWANE ZULU, STINI, SHESHISA, MAKHOWENI, TURN LEFT MASIDAWANE, LOUISIANA, THANELA, EBRIDGINI, EMSHININI, EMTHINI, PROTEA PARK, MARBURG (TAXI RANK), BYTE GARAGE, MBANGO VALLEY, TAJ HOTEL, PORT SHEPSTONE TAXI RANK AND BACK.



LGKZNG13-2022-JUN

REGION: ALL

1) Application Number: APP0141525

3) Applicant: N CHILIZA ID NO. 8003145414088

Association: ZAMUKUTHULA TAXI ASSOCIATION

5) Existing Licence Holder: NOT APPLICABLE ID NO. NOT APPLICABLE

7) Type of application: NEW OPERATING LICENCE

9) Vehicle Type: MINIBUS

11) Region: UGU-OGWINI

2) Gazette Number: LGKZNG13-2022-JUN

Applicant Address: PO BOX 62828 PORT SHEPSTONE

4240

6) Existing Licence Holder Address:

NOT APPLICABLE

8) Operating Licence Number: NOTAVAILABLE

10) 1 X 15 (SEATED) + 0 (STANDING)

12.1 2100HE2100HE00142971 - ASSISI TO PORT SHEPSTONE

FROM ASSISI TAXI RANK, TURN LEFT ONTO ST FAITHS ROAD PROCEED ALONG ST FAITHS ROAD TOWARDS PORT SHEPSTONE, TURN RIGHT ONTO BOSTON DRIFT ROAD CROSS UMZIMKHULU RIVER, TURN LEFT TO KOIN UMZIMKHULU SUGAR MILL ROAD TOWARDS PORT SHEPSTONE TAXI AN BACK.STOPPING POINTS:FROM ASSISI TAXI RANK MGOLOMI TURN LEFT ONTO ST FAITHS ROAD, PICKING UP AND DROPPING OF PASSENGERS IN THE FOLLOWING AREAS: ASSISI, MANGQUZUKA SCHOOL, KWAMAVUNGUZA, CHIEF ROAD, MPAKAMENI, KWA MCHUNU, VUSHABA, GREENSIDE ESILENGENI, MPONGWANE ZULU, STINI, SHESHIAS, MAKHOWENI, TURN LEFT MASIDAWANE, LOUISIANA, THANELLA, EBRIDGINI, ESIBHANANENI, EZIMBALINI, PORT SHEPSTONE, AN BACK.ALTERNATIVE: ASSISI TAXI RANK TO PORT SHEPSTONE VIA MARBURGFROM ASSISI TAXI RANK, TURN LEFT ONTO ST FAITHS ROAD PROCEED ALONG WITH ST FAITHS ROAD TOWARDS PORT SHEPSTONE, TUN RIGHT ONTO BOSTON DRIFT ACROSS UMZIMKHULU RIVER TURN RIGHT TO JOIN UMZIMKHULU SUGAR MILL ROAD TOWARDS MARBURG, TURN LEFT ONTO P MAIN HARRING ROAD, PROCEED TOWARDS PORT SHEPSTONE, TURN LEFT PASS BYTE GARAGE, TAJ HOTEL, TURN LEFT ONTO PORT SHEPSTONE TAXI RANK AND BACK.STOPPING POINTS:FROM ASSISI TAXI RANK MGOLOMI TURN LEFT ONTO ST FAITHS ROAD, PICKING UP AND DROPPING OF PASSENGERS IN THE FOLLOWING AREAS: ASSISI, MANGQUZUKA SCHOOL, KWAMAVUNGUZA, CHIEF ROAD, MPAKAMENI, KWA MCHUNU, VUSHABA, GREENSIDE ESILENGENI, MPONGWANE ZULU, STINI, SHESHISA, MAKHOWENI, TURN LEFT MASIDAWANE, LOUISIANA, THANELA, EBRIDGINI, EMSHININI, EMTHINI, PROTEA PARK, MARBURG (TAXI RANK), BYTE GARAGE, MBANGO VALLEY, TAJ HOTEL, PORT SHEPSTONE TAXI RANK AND BACK.



LGKZNG13-2022-JUN

REGION: ALL

Application Number: APP0141526 1)

Applicant: M REDMAN 3) ID NO. 4606040074080

Association: BAMBANANI TAXI ASSOCIATION(KZN)

Existing Licence Holder: NOT APPLICABLE 5)

ID NO. NOT APPLICABLE

Type of application: NEW OPERATING LICENCE

Vehicle Type: MINIBUS 9) Region: UGU-OGWINI

Gazette Number: LGKZNG13-2022-JUN 2)

Applicant Address: 4) P O BOX 11172 PORT SHEPSTONE

Existing Licence Holder Address: 6) NOT APPLICABLE

Operating Licence Number: NOTAVAILABLE 8)

10) 1 X 15 (SEATED) + 0 (STANDING)

11) 12.1

2206EO2206EZ00055165 - 4 PORT EDWARD / XOLO / GCILIMA ROUTE
PORT EDWARD TAXI RANK TOWARDS XOLO ROUTE TRIBAL AREA, PORT EDWARD / IZINGOLWENI TAR ROAD, TURN RIGHT PENDUKA TOWARDS
GCILIMA AND TOWARDS MARGATE TAXI RANK PROCEED WITH GRAVEL ROAD -PENDUKA MANZAMHLOPHE GRAVEL ROAD PROCEED PASS JABULANI
STORE D1095 GRAVEL XOLO SERVICE GRAVEL ROAD PROCEED LONG TOWARDS GDILIMA, KWAMKHIZA STORE - DROP OFF AND PICK UP TURN LEF'
TO D1092 NKONENI, TURN AROUND AT NKONENI / TUTUKA TAXI RANK, TURN RIGHT - OKHUSHWINI GRAVEL ROAD - THOKOTHE ROAD - SERVICE
ROAD, DELIHLAZO TAXI RANK, TURN AROUND SAME ROUTE BACK.

2206EO2206EZ00194263 - GCILIMA TO MARGATE GCILIMA TAXI RANK

FROM GCILIMA R-D MARGATE, SERVICE TURN LEFT NKAMPINI-MBAMBI HIGH SCHOOL PICK UP DROP OFF MOADI STOPPING ZONE, TURN RIGHT D203-BHOKODISA, STOP AT MHLABULUNGILE SCHOOL, THANDOKUHLE STORE/SHAKA STORE DROP OFF AND PICK UP, PROCEED ALONG 1203, TURN LEFT R81 TOWARDS MARGATE, TURN LEFT AT RAMSGATE TURN OFF, TURN RIGHT AT ALFORD AVENUE, TURN LEFT IN MARINE DRIVE, TURN INTO EMOYEI TAXI RANK, RETURN SAME BACK TO GCILIMA.

12.3 2206EO2206EZ00194265 - 8.GCILIMA ROUTE TO MARGATE.

FROM GCILIMA TAXI RANK, GCILIMA ROAD, MARGATE SERVICE TURN LEFT NKAMPINI MBAMBI HIGH SCHOOL PICK UP AND DROP OFF, MQADI STOPPING ZONE TURN RIGHT D203 BHOKODISA, STOP AT MHLABULUNGILE SCHOOL, THANDOKUHLE / SHAKA STORE DROP OFF AND PICK UP, PROCEED ALONG D203, TURN LEFT AT B61 TOWARDS MARGATE, TURN LEFT AT RAMSGATE TURN OFF, TURN LEFT IN MARINE DRIVE, TURN RIGHT INTO EMOYENI TAXI RANK, AND RETURN OPPOSITE ROUTE BACK.

12.4 2206EV2206EZ00055166 - GCILIMA TO MARGATE

GCILIMA TAXI RANK, GCILIMA ROAD, MARGATE, SERVICE - TURN LEFT NKAMPINI - MBAMBI HIGH SCHOOL PICK UP AND DROP OFF, MQADI STOPPING ZONE, TURN RIGHT D203 - BHODISA, STOP AT MHLABULUNGILE SCHOOL, THANDOKUHLE / SHAKA STORE DROP OFF AND PICK UP PROCEED ALONG D203, TURN LEFT R61 TOWARDS MARGATE, TURN LEFT AT RAMSGATE TURN OFF, TURN RIGHT AT ALFORD AVENUE, TURN LEFT IN MARINE DRIVE, TURN RIGHT INTO EMOYENI TAXI RANK, RETURN OPPOSITE ROUTE BACK.

12.5 2206EV2206EZ00194264 - MVUTSHINI TO MARGATE

> FROM MYUTSHINI STAR POINTS TAXI RANK, PROCEED WITH GRAVEL ROAD TO MANKUNTSHANE PICK UP AT MBHELE BUS STOP, TURN RIGHT TO D1091 AT BANGUNI STORE PICK UP BANGUNI STORE, PROCEED THEN TURN LEFT INTO GRAVEL ROAD OATLANDS TOWARDS GAMALAKHE, TURN RIGHT INTO FASCADALE ROAD TO RAMSGATE PICK UP AND DROP OFF RAMSGATE TURN LEFT WITH 1820 TO MARGATE-PROCEED WITH MARINE DRIVE TURN RIGHT TO MARGATE TAXI RANK, SAME ROUTE BACK TO MVUTSHINI.

12.6

2206EZ2100CY00055167 - GCILIMA TO MARGATE TAXI RANK
FROM MARGATE TAXI RANK TURN LEFT IN 81 MARINE DRIVE PROCEED ON THE R61 TOWARDS RAMSGATE, USE OLD RAMSGATE ROAD - ROAD AT
SOUTHBROOM, TURN RIGHT INTO BUSHY VALE NO.1 PROCEED ON GRAVEL ROAD COME OUT AT BUSHY VALE NO.3 D337 - MARINA BEACH, PICK UP AT
GCILIMA PHATHWA HIGH SCHOOL, TURN ON THE RIOZMARINA BEACH, PICK AND DROP OFF ZONE AT SOUTHBROOM, TURN LEFT ON THE RIOZ TO
RAMSGATE, TAKE RAMSGATE TURN OFF ON TOLL ROAD, TURN RIGHT AT ALFORD AVENUE, TURN LEFT IN 81 MARINE DRIVE TURN RIGHT INTO

12.7 2206EZ22067A00055168 - MVUSHINI TO MARGATE

> MVUSHINI ROUTE TURN LEFT INTO MARINE DRIVE, PROCEED STRAIGHT INTO MARINE DRIVE, TURN RIGHT INTO FASCADALE ROAD TURN RIGHT INTO GRAVEL ROAD - OATSLANDS - TOWARDS GAMALAKHE, TURN RIGHT INTO D097, TURN LEFT INTO D1091 AT BUNGANI STORE PROCEED STRAIGHT INTO GRAVEL ROAD, PICK UP, WILTON ROAD - PROCEED LEFT STOF AT THE STAP POINTS RANK, MVUTSHINI STOP - OFF AND PICK UP, WILTON ROAD - PROCEED LEFT STOF AT MBHELE STOP - PICK UP AND DROP OFF POINTS, TURN RIGHT MANKUTSHANE ROAD GRAVEL, TURN AROUND AT MANKUTSHANE RANK SAME ROUTE BACK TO MARGATE.

12.8 2206FG21008S10055171 - PORT EDWARD TO PORT SHEPSTONE

> FROM TAXI RANK TURN RIGHT IN MARINE DRIVE - R61, PROCEED WITH MARINE DRIVE TOWARDS SHELLEY BEACH, MANABA PICK UP ON MARINE FROM TAXI HANK TORN HIGH IN MARINE DRIVE - HST, PROCEED WITH MARINE DRIVE I TOWARDS SHELLEY BEACH, MANABA PICK UP ON MARINE DRIVE - GOLDEN MOON, DROP OFF IN MARINE DRIVE - UVONGO BUS STOP UVONGO - MARINE DRIVE PICK UP AND DROP OFF AT ST. MICHAEL-ON-SEA PROCEED MARINE DRIVE, STOP AND PICK UP AND DROP OFF AT ST. MICHAEL-ON-BRIVE, STOP AND PICK UP IN MARINE DRIVE (OLD DRIVE-IN), PROCEED WITH MARINE DRIVE-PICK UP AND DROP OFF AT OLD MCDONALDS FARM, STOP AND DROP OFF AT PORT SHEPSTONE TECHNIKON PROCEED WITH THE \$1 - TURN RIGHT AT QUARRY ROAD INTERSECTION, TURN LEFT IN BAZELY ROAD, TURN LEFT IN CONNER STREET, TURN RIGHT IN MCARTHUR STREET, TURN RIGHT IN DENNIS SHEPSTONE, TURN LEFT IN RYDER STREET ACROSS NELSON MANDELA DRIVE INTO PORT SHEPSTONE TAXI RANK SAME ROUTE BACK.

12.9 2206FG22067A00194261 - PORT EDWARD TO PORT SHEPSTONE

> FROM PORT EDWARD TAXI RANK TURN RIGHT TO THE ROBOT. AT THE ROBOT TURN LEFT TO 81 AND PROCEED WITH R61 TOWARDS MUNSTER PICK FROM PORT EDWARD TAXI RANK TURN RIGHT TO THE ROBOT, AT THE ROBOT TURN LEFT TO \$1 AND PROCEED WITH R61 TOWARDS MUNSTER PICK UP AND DROP OFF AT MUNSTER, PROCEED TO TRAFALGAR PICK UP AND DROP OFF AND PROCEED TOWARDS SAN LAMEER PICK UP AND DROP OFF MARINA BEACH PROCEED TOWARDS SOUTHBROOM BUS STOP PICK UP AND DROP. PROCEED STRAIGHT WITH \$1, TURN LEFT TO ALFORD ROAD AND TURN RIGHT WITH ALFORD TO R\$20, PROCEED WITH R620 MARINE DRIVE TO MANABA PICK UP AND DROP OFF AT MANABA BUS STOP, PROCEED WITH MARINE DRIVE UVONGO PICK UP AND DROP OFF VONGO BUS STOP, PROCEED TO ST MICHAELS, PICK UP AND DROP OFF AT ST MICHAELS, PROCEED TO SHELLY BEACH STOP AT ABRI SPIES PICK UP AND DROP OFF, PROCEED WITH MARINE DRIVE TOWARDS MC DONALDS FARM STOP AND DROP OFF PORT SHEPSTONE TECHNIKON PROCEED WITH R61TURN RIGHT IN DENNIS SHEPSTONE TURN LEFT IN BAZLEY ROAD TURN LEFT INTO CORNNER ROAD TURN RIGHT IN MC ARTHUR STREET TURN RIGHT IN DENNIS SHEPSTONE TURN LEFT IN RYDER STREET ACROSS NELSON MANDELA INTO PORT SHEPSTONE TAXI RANK SAME ROUTE BACK TO PORT EDWARD. (CHANGE OF STARTING POINT) AS PER THE DECISION OFF THE ROAD DROP.



LGKZNG13-2022-JUN

REGION: ALL

12.10 2206FG2206EZ00055162 - MARGATE TO PORT EDWARD

> FROM MARGATE TAXI RANK TURN LEFT TO MARINE DRIVE.PICK UP AT VILLA DEL SOL.TURN RIGHT ALFORD AVENU®1 - TURN LEFT R61 TOLL ROAD, PROCEED WITH TOLL THROUGH SOUTHBHROOM, PICK UP AND DROP OFF SOUTHBROOM, PROCEED ALONG 1620 TOWARDS PORT EDWARD, PICK UP AND DROP OFF AT SAN LAMEER, PROCEED ON THE 1620 TOWARDS TRAFALGAR, PICK AND DROP OFF AT TRAFALGAR PROCEED ON THE 1620 TOWARDS MUNSTER, PICK UP AND DROP OFF AT TRAFALGAR PROCEED ON THE 1620 PICK UP AND DROP OFF AT IZINGOLWENI TURN OFF, PROCEED 1630 TOWARDS PORT EDWARDS SAME ROUTE BACK TO MARGATE.

12.11 2206FG2206FK00055163 - 2. PORT EDWARD /IZINGOLWENI/BRAEMER/MARGATE ROUTE.

FROM BRAEMAR ROAD, IZINGOLWENI, PORT EDWARD, TURN LEFT INTO BRAEMAR ROAD, PROCEED ALONG BRAEMAR ROAD TOWARDS IZINGOLWENI, TURN RIGHT - GRAVEL ROAD BRAEMAR/ NZIMANDE ROAD, ENKONENI STORE-DROP OFF AND PICK UP, PROCEED ALONG GRAVEL ROAD- ENKOMENI TOWARDS NZIMANDE, PROCEED ALONG PASS ENTABENI SCHOOL, PROCEED SOMBISI STORE, TURN LEFT 12661 TO WOZA PROCEED TO BAMBULA TAXI RANK TONGAAT ROAD TOWARDS PORT EDWARD PROCEED PAST TONGASI SCHOOL, TONGASI TAXI RANK,BALUNA ROA TURN RIGHT TOWARDS PORT EDWARD TAXI RANK SAME ROUTE BACK.

12.12

2206FG2206FQ00055164 - PORT EDWARD TO WOZA
FROM PORT EDWARD TO WOZA
FROM PORT EDWARD TAXI RANK TURN RIGHT INTO MAIN ROAD ROBOTS PROCEED F61 TOLL TOWARDS MARGATE, PROCEED F61 PAST PALM
BEACH, TURN LEFT TOWARDS IZINGOLWENI, NZIMAKWE ROAD - TAR ROAD PROCEED TO THE OLD MUNSTER ROAD—MUNSTER SHOPPING CENTR
TURN RIGHT INTO IZINGOLWENI GRAVEL ROAD PASS JERICO STORE, PICK UP AND DROP OFF AT GATE STORE, TONGASI ROAD \$\mathbb{D}\$097,TURN RIGHT
D0861 - WOZA ROAD PROCEED STRAIGHT ALONG WOZA ROAD, TURN LEFT TO PORT EDWARD TAXI RANK. ING CENTRE.

12.13 2206FG2206LS10055170 - 8, LAMONT ROUTE - MARGATE.

FROM MANKUTSHANE RANK, TURN RIGHT GRAVEL ROAD D1091, STOP MONDE HIGH SCHOOL PROCEED ALONG D1091 GRAVEL ROAD, DLAMINI STOP PICK AND DROP OFF,MTHOMBOTHI SCHOOL STOPPING ZONE PROCEED ALONG TO LUDIMOLA CLINIC- PICK AND DROP OFF ZONE, LAMONG BIG STOP - STOP OFF AND PICK UP - DIP TANK, TURN OFF TO SERVICE ROAD NOMWEMABALA, TURN RIGHT TOWARDS SUNDUZA ROAD PROCEED STRAIGHT WITH DINGSTONE GRAVEL ROAD, TURN AROUND AT SUNDUZA TAXI RANK USE THE SAME ROUTE BACK TO MARGATE TAXI RANK AND

12.14 2206FG220BGG00194259 - PORT EDWARD TO WOZA / NZIMAKWE ROUTE

FROM PORT EDWARD TAXI RANK TURN RIGHT INTO MAIN ROAD ROBOT. PROCEED 161 TOLL TOWARDS MARGATE , PROCEED 161 PALM BEACH, TURN FROM PONT EDWARD 12X RANK 10M RIGHT INTO MAIN ROAD ROBOT, PROCEED TO TOLE TOWARDS MARGATE, PROCEED TO FALM BEACH, I LEFT TOWARDS IZINGOLWENI. NZIMAKWE ROAD ---TARR ROAD, PROCEED TO MUNSTER ROAD "MUNSTER SHOPPING CENTRE, TURN RIGHT INT IZINGOLWENI GRAVEL ROAD PASS JERICHO STORE PICK UP AND DROP OFF AT GATE STORE, THONGASI ROAD 18097, TURN RIGHT D0861- WOZA ROAD, PROCEED STRAIGHT ALONG WOZA ROADD, TURN LEFT TO PORT EDWARD TAXI RANK.

12.15 2206FG220BGG00194260 - PORT EDWARD - XOLO/ GCILIMA ROUTE

FROM PORT EDWARD / XOLO/ GCILIMA ROUTEPORT EDWARD TAXI RANK TOWARDS XOLO ROUTE TRIBAL AREA, PORT EDWARD/ IZINGOLWENI TARR ROAD, TURN RIGHT PENDUKA TOWARDS GCILIMA AND MARGATE TAXI RANK, PROCEED WITH GRAVEL ROAD --- PENDUKA MANZAMHLOPHE GRAVEL ROAD, PROCEED PASS JABULANI STORD 1095 GRAVEL XOLO SERVICE GRAVEL ROAD, PROCEED ALONG TOWARDS GCILIMA, KWA MKHIZE STORE? DROP OFF AND PICK UP, TURN LEFT TO D1092 NKOTHANENI, TURN AROUND AT NKOTHANENITHIUTHUKA TAXI RANK, TURN RIGHT OKHUSHWINI GRAVEL ROAD, THOKOTHE ROAD SERVICE DELIHLAZO TAXI RANK, TURN AROUND SAME BACK.

12.16 220BGG2206EZ00194262 - PORT EDWARD TO MARGATE.

> FROM PORT EDWARD TAXI RANK TURN RIGHT TO THE ROBOT, AT THE ROBOT. TURN LEFT TO **B**1 AND PROCEED WITH R61 TOWARDS MUNSTER PICK UP AND DROP OFF AND PROCEED TOWARDS SAN LAMEER PICK UP AND DROP OFF MARINA BEACH PROCEED TOWARDS. SOUTHBROOM BUS STOP PICK UP AND DROP OFF, PROCEED STRAIGHT WITH **R**61, TURN LEFT TO ALFORD. ROAD AND TURN RIGHT WITH ALFORD TO P620, PROCEED WITH R620 TO EMOYENI TAXI RANK, SAME ROUTE BACK TO THE RANK

12.17 220BGG2206FG00194258 - PORT EDWARD / BRAEMAR/IZINGOLWENI/ MARGATE ROUTE

STARTING POINT – BREAMER ROAD, IZINGOLWENI, PORT EDWARD TURN LEFT INTO BREAMER ROAD. PROCEED ALONG BREAMER ROAD TOWARDS IZINGOLWENI, TURN RIGHT- GRAVEL ROAD BREAMER /NZIMAKWE ROAD, ENKONENI STORE- DROP OFF AND PICK UP, PROCEED ALONG GRAVEL IZINGOLWEIN, 10NN HIGHT 19 GAVEL HOAD BREAMEN INZIMARWE HOAD, EINONEHI STORE JUDG OFF AND FICK OFF, FROEED ALDING GHAW ROAD – ENKONENI TOWARDS NZIMAKWE, PROCEED ALDING, PASS ENTABENI SCHOOL, PROCEED SOMPISI STORE, TURN LEFT 1861 TO WOZA PROCEED TO BHAMBULA TAXI RANK, THONGASI ROAD TOWARDS PORT EDWARD, PROCEED PASS THONGASI SCHOOL, THONGASI TAXI RANK, BALULA ROAD, TURN RIGHT TOWARDS PORT EDWARD TAXI RANK, SAME ROUTINE BACK.

12.18 220BGY2206EZ00194266 - LAMONT ROUTE- MARGATE .

> FROM MANKUNTSHANE RANK, TURN RIGHT GRAVEL ROAD D1091, STOP MLONDE HIGH SCHOOL, PROCEED ALONG D1091 GRAVEL ROAD, DLAMINI STOP PICK UP AND DROP OFF, MTHOMBOTHI SCHOOL STOPPING ZONE, PROCEED ALONG TO LUDIMALA CLINIC --- PICK UP AND DROP OFF ZONE, LAMONT BIG STOP? DROP OFF AND PICK UP? DIP TANK, TURN OFF TO SERVICE ROAD NGWEMABALA, TURN TOWARDS SUNDUZA TAXI RANK. USE THE SAME ROUTE BACK TO MARGATE TAXI RANK AND RETURN.

KZPRERC2807320 - PORT EDWARD TO WOZA (ALTERNATIVE ROUTE)
FROM WOZA NKONENI SPORTS FIELD PROCEED TO WOZA PICK AND DROP OFF KWANDELU, PROCEED TO MSINSINI PICK AND DROP OFF, PROCEED ALONG D0861 TURN LEFT P69 DROP OFF KWAMHAMBULA, TURN RIGHT D1097, PROCEED ALONG PICK AND DROP AT THONGATHI BUS STOP, TURN RIGHT INTO R61, PROCEED TO LEISURE BAY PICK AND DROP, THEN PROCEED TO PORT EDWARD AT THE ROBOT TURN RIGHT TO IZINGOLWENI AND TURN LEFT TO PORT EDWARD TAXI RANK AND RETURN BACK USING THE SAME ROUTE.

12.20

KZPRERC2807369 - PHENDUKA TO MARGATE FROM PHENDUKA PICK AND DROP ESIDODANENI, PROCEED ALONG WITH P732 PICK AND DROP AT MANZAMHLOPHE MPCC, PROCEED PICK AND DROP AT THOKOTHE, PROCEED PASS OKHUSHWINI, PROCEED PICK AND DROP HOLOTHE, PROCEED PICK AND DROP OFF JABULA INN, PROCEED PICK AND DROP OFF AT PISTOL SALOON, PROCEED TO RAMSGATE BUS STOP PICK AND DROP OFF AT PISTOL SALOON, PROCEED TO RAMSGATE BUS STOP PICK AND DROP, TURN RIGHT TO EMOYENI CENTRE TAXI RANK AND RETURN BACK USING THE SAME ROUTE.

12.21 KZPRERC2807418 - BRAEMAR TO MARGATE

KZPHERC2807418 - BHAEMAR TO MARIGATE
FROM BRAEMAR STORE TURN RIGHT TO IZINGOLWENI ROAD, TURN LEFT INTO F69 PICK UP AND DROP OFF AT GATE STORE, PROCEED TO MUNSTER
ROAD, T JUNCTION TURN LEFT OR RIGHT TO MUNSTER PICK AND DROP AT MUNSTER SHOPPING CENTER, THEN TURN LEFT INTO F61 BOTH JOIN
R61, PROCEED PICK AND DROP PASS TRAFALGAR, SAN-LAMEER, PROCEED PICK AND DROP MARINA BEACH, SOUTHBROOM, PROCEED WITH F61
PICK AND DROP, RAMSGATE NORTH OFF RAMP PASS ALFORD ROAD, TURN LEFT INTO F620 PICK AND DROP AT RAMSGATE NORTH BUS STOP,
PROCEED AND TURN RIGHT EMOYENI CENTRE TAXI RANK AND RETURN BACK USING THE SAME ROUTE.

12.22

KZPRERC2807467 - NKONENI TO MARGATE
FROM NKONENI OPPOSITE NKONENI SPORT FIELD PROCEED WITH D0861 PICK AND DROP KWANDELU, PROCEED MSINSINI TURN LEFT INTO F69
DROP OFF BHAMBULA TAXI RANK, PROCEED PICK AND DROP AT GATE STORE, PROCEED TO MUNSTER SHOPPING CENTRE, TURN LEFT INTO F61
PROCEED PICK AND DROP TRAFALGAR, PROCEED PICK AND DROP SAN-LAMEER, PROCEED PICK AND DROP MARINA BEACH, PROCEED PICK AND DROP OFF SOUTH BROOM, TURN LEFT R620 PICK AND DROP PISTOL SALOON, THEN PROCEED PICK AND DROP AT RAMSGATE BUS STOP, THEN PROCEED AND TURN RIGHT INTO EMOYENI CENTRE (MARGATE) TAXI RANK AND RETURN BACK USING THE SAME ROUTE.

KZPRERC2807516 - KWALATSHODA TO MARGATE 12.23

REPRENZEUTE AWALATSHODA PROCEED WITH LATSHODA TURN LEFT INTO R61 PICK AND DROP MUNSTER, TRAFALGAR, SAN-LAMEER, PICK AND DROP MARINA BEACH, PROCEED PASS SOUTHBROOM, TURN LEFT INTO R620 PICK AND DROP PASS PISTOL SALOON, PROCEED PICK AND DROP PASS RAMSGATE BUS STOP PROCEED AND TURN RIGHT MARGATE/EMOYENI CENTRE TAXI RANK AND RETURN BACK USING THE SAME ROUTE.



REGION: ALL

LGKZNG13-2022-JUN

12.24

KZPRERC2807565 - KWALATSHODA TO PORT EDWARD FROM KWALATSHODA PROCEED TO KWALATSHODA ROAD, TURN RIGHT **B**1, PROCEED PICK AND DROP PASS MATIRSON SQUARE, PICK AND DROP ESTUARY HOTEL, PROCEED AND TURN RIGHT AT THE ROBOT TO IZINGOLWENI ROAD, PROCEED AND TURN LEFT INTO PORT EDWARD TAXI RANK AND RETURN BACK USING THE SAME ROUTE.



LGKZNG13-2022-JUN REGION: ALL

	Application Number: ADD04.44500		Constitution OKANOGO 0000 ILIN	
1)	Application Number: APP0141528	2)	Gazette Number: LGKZNG13-2022-JUN	
3)	Applicant: BL CEBEKHULU ID NO. 8309035664082	4)	Applicant Address: P.O. BOX 322	
	Association: A RANK TAXI ASSOCIATION		EMPANGENI RAIL	
			3880	
5)	Existing Licence Holder: NOT APPLICABLE ID NO. NOT APPLICABLE	6)	Existing Licence Holder Address: NOT APPLICABLE	
	ID NO. NOT APPLICABLE		NOT APPLICABLE	
7)	Type of application: NEW OPERATING LICENCE	8)	Operating Licence Number: NOTAVAILABLE	
9)	Vehicle Type: MINIBUS	10)	1 X 15 (SEATED) + 0 (STANDING)	
11)	Region: KING CETSHWAYO			
12.1	2207XJ11008Z10052062 - A-RANK TO JOHANNESBURG			
	FROM APPROVED A-RANK INTO R34 INTO N11 INTO R23 WANDERERS STREET, PARK CITY TAXI RANK N02, JOHANNESBURG DIRECT AND RETURN			
		WITH PASSENGERS.		
12.2	2207XJ2202BQ10052061 - A-RANK TO NEWCASTLE			
	FROM APPROVED A-RANK INTO R34 INTO NII KERK HAND INTO VOORTREK PASSENGERS.	KER & PI	ROCEED TO NEWCASTLE TAXI RANK AND RETURN WITH	
12.3	2207XJ2202EN10052067 - A-RANK TO ESTCOURT			
	FROM APPROVED A-RANK R34, BIYELA STREET, BRYN STREET, OK BAZAAR, HANDSON ROAD, TANNER ROAD, 12, PASS GINGINDLOVU PASS MANDENI PASS TUGELA, MAPHUMULO PASS GREYTOWN ALONG 174 PASS MOOI-RIVER ALONG 18622, R103, DIAMOND ROAD, HARDING STREET, ALEXANDER STREET TO ESTCOURT AND RETURN WITH PASSENGERS.			
12.4	2207XJ2206LS10052063 - A-RANK TO DURBAN			
	FROM APPROVED A-RANK R34, N2, M27, M4, R102, M17 TO DURBAN STATIC	N AND F	ASS BEREA AND RETURN WITH PASSENGERS.	
12.5	2207XJ2206WA10052066 - A-RANK TO MANDINI			
	FROM APPROVED A-RANK R34, BRYN STREET INTO OK BAZAAR HANDSON MANDENI TAXI RANK AND RETURN WITH PASSENGERS.	ROAD, T	ANNER ROAD, Nº PASS GINGINDLOVU AND PROCEED TO	
12.6	2207XJ2206Y410052058 - A-RANK TO MELMOTH			
	FROM APPROVED A-RANK INTO R34 INTO PIET RETIEF INTO REKENHOLDM	INITO VII	CTODIA STREET TO MEI MOTH DANK DICK AND DROP AND BETI IDN	
	WITH PASSENGERS	INTO VI	TIONIA STREET TO MELIMOTTI HANK FICK AND DROF AND RETORIN	
12.7	2207XJ22071T10052057 - A-RANK TO ESHOWE			
	FROM APPROVED A-RANK INTO R34, INTO R66 INTO OSBORN ROAD TO ES	SHOWE F	RANK PICK AND DROP AND RETURN WITH PASSENGERS.	
12.8	2207XJ2207EP10052065 - A-RANK TO NKANDLA			
	FROM APPROVED A-RANK R34, PIET RETIEF, R226, P503, TO NKANDLA AND	RETUR	WITH PASSENGERS.	
12.9	2207XJ2207J510052059 - A-RANK TO VRYHEID			
	FROM APPROVED A-RANK R34 INTO EAST STREET INTO CHURCH STREET	INTO VR	YHEID PLAZA PICK AND DROP AND RETURN WITH PASSENGERS.	
12.10	2207XJ2207W300052056 - A-RANK TO RICHARDS BAY	DDOD AV	A D. D. ADDROVED TAVI DANIK DETUDNIMITU DAGGENGEDO	
12.11	FROM APPROVED A-RANK INTO R34, INTO JOHN ROSS HIGHWAY TO RICHA 2207XJ2207XJ00052064 - A-RANK TO EMPANGENI	RDSBAY	C.B.D. APPROVED TAXIRANK, RETURN WITH PASSENGERS.	
12.11				
10.10	FROM APPROVED A-RANK R34, R68 FORTH LIOUS BABANANGU INTO NQUT	HU TAXI	HANK TO EMPANGENI WITH PASSENGERS.	
12.12	2207XJ2207XJ00052068 - A-RANK TO MKUZE			
	FROM APPROVE A-RANK R34 BIYELA STREET, BRYN STREET, OK BAZAAR, MTUBATUBA ALONG P237 PASS HLUHLUWE AND PROCEED TO MKUZE AND	UNION S	BIHEE I, Z.S. M ROAD M2 PASS NSELENI INTO R102 PASS N WITH PASSENGERS.	
12.13	290909369000HUM93954 - A-RANK TO ULUNDI			
	FROM APPROVED A-RANK IN EMPANGENI TURN RIGHT MAIN ROAD R84 TU UP AND DROP OFF. PROCEED TO BIYELA STREET AT THE ROBOT TURN RI			
	TO R66 PROCEED WITH R66, TURN RIGHT TO P/. PROCEED TO ULUNDI TAX			
12.14	PASSENGERS. 290909369000HUM94273 - A-RANK TO KWANGWANASE			
12.14				
	FROM APPROVED A-RANK IN EMPANGENI TURN RIGHT MAIN ROAD R84 TU UP AND DROP OFF, PROCEED TO TURN RIGHT TO MAXWELL STREET AT T TURN LEFT TO JOIN N2 PROCEED TURN RIGHT TO P522/1 PROCEED TO D8 THE SAME ROUTE TO A RANK WITH PASSENGERS.	HE ROBO	OT TURN LEFT TO JOIN B 4 PROCEED STRAIGHT AT THE ROBOT	
12.15	290909369000HUM94592 - A-RANK TO MTUBATUBA			
	FROM APPROVED A-RANK IN EMPANGENI TURN RIGHT MAIN ROAD F84 TU UP AND DROP OFF, PROCEED TO TURN RIGHT TO MAXWELL STREET AT T TURN LEFT TO JOIN R102 PROCEED TO JOIN N2 FROM THE SOUTH AND TU ROAD TURN RIGHT TO INYATHI ROAD TO MTUBATUBA RANK AND RETURN	HE ROBO RN RIGH	OT TURN LEFT TO JOIN B 4 PROCEED STRAIGHT AT THE ROBOT IT TO P237 ROAD TO MTUBATUBA THEN TURN LEFT TO RIVERVIEW	
12.16	290909369000HUM94911 - A-RANK TO TONGAAT			
	FROM APPROVED A-RANK IN EMPANGENI TURN RIGHT MAIN ROAD R84, TU UP AND DROP OFF, PROCEED TO MAXWELL STREET AT THE ROBOT TURN TURN RIGHT TO JOIN N2 PROCEED WITH N2 TURN LEFT OFF RAMP BEFOR PROCEED TO TONGAAT TAXI RANK AND RETURN ALONG THE SAME ROUT	LEFT TO	O JOIN 184 MAIN ROAD AT THE ROBOT (JOHN ROSS HIGHWAY), NAT PLAZA (TOLLGATE), TURN RIGHT TO WATSON HIGHWAY	
	•			



LGKZNG13-2022-JUN

REGION: ALL

12.17	KZPRERC2724951 - A-RANK TO NHLABANE
	FROM APPROVED A-RANK EMPANGENI TURN LEFT INTO MAIN ROAD R34 TURN RIGHT INTO MAXWELL STREET AT THE ROBOT TURN LEFT MAIN LEFT ROAD R34 PROCEED, AT MINIBUS STOP PICK AND DROP OFF JOHN ROSS BUSINESS INTERCHANGE PARKS, PROCEED MAIN ROAD R34 AT MINIBUS STOP AND DROP OFF MERENSEE PROCEED TO NHLABANE TAXI RANK ALONG R34 AND RETURN USING SIMILAR ROUTE.
12.18	KZPRERC2725000 - A-RANK TO JOHN ROSS INTERCHANGE BUSINESS PARK
	FROM APPROAVED A-RANK TURN RIGHT MAIN ROAD F84, PROCEED TO JOHN- ROSS HIGHWAY TURN LEFT TO JOHN ROSS ECOJUNCTION PICK AND DROP THEN RETURN TO A-RANK WITH PASSENGERS USING THE SAME ROUTE.
12.19	KZPRERC2725049 - A-RANK TO QALAKABUSHA (CORRECTIONAL SERVICES)
	FROM APPROVED A-RANK IN EMPANGENI TURN LEFT MAIN ROAD R34 PROCEED, OUTSIDE QALAKABUSHA (CORRECTIONAL SERVICES) PICK AND DROP TURN LEFT TO GWALAGWALA AVENUE THEN TURN LEFT PRESIDENT SWART AVENUE PICK AND DROP AT JUBA CRESCENT PROCEED TO NDLANZI CRESCENT PICK AND DROP AND RETURN TO A-RANK WITH PASSENGERS USING TH

12.20 KZPRERC2725098 - A-RANK TO GARDEN CLINIC/NPA

> FROM APPROVED A-RANK IN EMPANGENI TURN RIGHT MAIN ROAD R84 TURN LEFT TO BIYELA STREET AT MINIBUS STOP PICK AND DROP THEN PROCEED WITH BIYELA STREET OUTSIDE GARDEN CLINIC PICK AND DROP AND THEN TURN RIGHT TO UKULA STREET AT THE FOURWAY STOP THEN TURN RIGHT TO UNION STREET AND PROCEED, AT THE MINISTOP PICK AND DROP OUTSIDE THE NPA HOSPITAL AND RETURN TO A-RANK USING THE

12.21 KZPRERC2725147 - A-RANK TO EMPANGENI RAIL FROM APPROVED RANK A-RANK TURN RIGHT MAIN ROAD 1334, AT THE ROBOT TURN RIGHT THEN TURN RIGHT TO REX HENDERSON PICK AND DROP OFF AT MINIBUS STOP BEFORE ENGEN GARAGE PROCEED & TURN LEFT INTO THURNBULL STREET, TURN RIGHT TO MAIN ROAD 134, PROCEED TO TURN RIGHT AT THE ROBOT INTO TURNER ROAD PROCEED TO EMPANGENI RAIL RANK (B-RANK) AND RETURN TO A-RANK WITH PASSENGERS USING

12.22 KZPRERC2725196 - A-RANK TO ZIDEDELE (ALTERNATIVE1)

FROM APPROVED A-RANK IN EMPANGENI TURN RIGHT TO MAIN ROBOT TURN LEFT 1902 PROCEED THEN TURN LEFT TO ZSM ROAD STOP TURN RIGHT TO NKULULEKO ROAD PICK AND DROP ZWELETHU TURN RIGHT TO CELINHLANHLA ROAD PICK AND DROP TURN RIGHT TO BACK USING THE SAME ROUTES WITH PASSENGERS.

A-RANK TO ZIDEDELE

SAME ROUTE.

FROM APPROVED RANK A-RANK IN EMPANGENI TURN RIGHT MAIN ROAD R34, TURN LEFT TO MAXWELL STREET AT THE ROBOT TURN LEFT TO COMMERCIAL STREET, TURN TO BIYELA STREET AT THE MINIBUS STOP PICK AND DROP PROCEED, TURN RIGHT TO MTUBATUBA ROAD CROSS AT FOUR WAY TO JOIN HOSPITAL STREET PROCEED TO TRUSH DRIVE THEN TURN RIGHT TO ZSM ROAD PICK AT DROP AT THE MINIBUS STOP, TURN LEF NKULULEKO ROAD PICK AND DROP, CELINHLANHLA STREET THEN TURN RIGHT TO SINQOBILE STREET, PICK AND DROP AT THE MINIBUS STOP AND REFILIBLY OF ARBAIK ISSING THE SAME ROLITE. RETURN TO A-RANK USING THE SAME ROUTE.

12.23 KZPRERC2725245 - A-RANK TO NONGOMA (ALTERNATIVE1)

FROM APPROVED A-RANK IN EMPANGENI TURN RIGHT INTO F84 GO STRAIGHT WITH MAIN ROAD R34 TURN LEFT INTO R102 PROCEED TO JOIN N2 GO STRAIGHT WITH N2, TURN LEFT TO JOIN R618 TOWARDS NONGOMA PASS HLABISA GO STRAIGHT TO NONGOMA TAXI RANK AND RETURN BACK TO A-RANK WITH ALONG THE SAME ROUTE.

12.24 KZPRERC2725294 - A-RANK TO NONGOMA (ALTERNATIVE2)

> FROM APPROVED A-RANK TURN RIGHT MAIN ROAD R34,STRAIGHT WITH R34 INTO MAIN ROAD R34, TURN RIGHT TO P700 GO STRAIGHT ALONG P700 THEN TURN RIGHT INTO R66 THROUGH ULUNDI STRAIGHT TO NONGOMA TAXI RANK PICK UP AND RETURN WITH PASSENGERS USING THE SAME ROUTE

12.25 KZPRERC2725343 - A-RANK TO PIETERMARITZBURG

> FROM APPROVED A-RANK IN EMPANGENI TURN INTO 1844 GO STRAIGHT WITH MAIN ROAD 1834 AT THE ROBOT (JOHN-ROSS HIGHWAY) TURN RIGHT TO JOIN N2 GO STRAIGHT WITH N2 TURN LEFT OFF RAMP TO JOIN N3 PROCEED ALONG N3 KEEP LEFT INTO DURBAN ROAD BE COMING CHIEF ALBERT LUTHULI STREET PROCEED TURN RIGHT INTO LANGALIBALELE STREET TURN LEFT TO PIETERMARITZBURG TAXI RANK PICK UP AND RETURN WITH PASSENGERS TO A-RANK USING THE SAME ROUTES.

12.26 KZPRERC2725392 - A-RANK TO DUNDEE

FROM APPROVED RANK A-RANK TURN RIGHT MAIN ROAD F34 GO STRAIGHT WITH R34 AT NKWALINI T-JUNCTION TURN RIGHT F66 GO STRAIGHT THEN TURN LEFT INTO R68 PASS BABANANGO PROCEED ALONG F68 PASS NOUTHU PROCEED ALONG F68 AND TURN LEFT INTO R33 AND PROCEED TURN RIGHT INTO DUNDEE TAXI RANK AND RETURN WITH PASSENGERS TO A-RANK USING THE SAME ROUTES.

12.27 KZPRERC2725441 - A-RANK TO LADYSMITH

> FROM APPROVED RANK A-RANK TURN RIGHT INTO R34 GO STRAIGHT WITH MAIN ROAD R34 AT NKWALINI T-JUNCTION TURN RIGHT R66 GO STRAIGHT THEN, TURN LEFT INTO R63 PASS BABANANGO PROCEED ALONG R68 PASS NOUTHU PROCEED ALONG R68 PASS DUNDEE AND TURN LEFT INTO R602 PROCEED WITH R602 ALONG TURN LEFT INTO N11 PROCEED ALONG INTO CRAW SHOW ROAD PROCEED INTO LYELL STREET AND TURN LEFT INTO LADYSMITH TAXI RANK AND RETURN WITH PASSENGERS USING THE SAME ROUTE.

KZPRERC2817512 - A-RANK TO STANGER
FROM APPROVED TAXI RANK ARANK AT EMPANGENI TURN RIGHT MAIN ROAD 84, TURN LEFT BIYELA STREET TO OK BAZAAR PICK AND DROP OFF, PROCEED TO TURN RIGHT AT MAXWELL ROAD AT THE ROBOT, TURN LEFT TO MAIN ROAD 84, PROCEED AT THE ROBOT TURN RIGHT TO RIO2, PROCEED UNTIL REACHING GINGINDLOVU, TURN LEFT INFO RIGH TURN RIGHT TO RIO2, TURN RIGHT WITH R74 AND TURN LEFT TO KING SHAKA ROAD, TURN LEFT INTO LINK ROAD, TURN RIGHT WITH R74 AND TURN LEFT TO KING SHAKA SUSING THE SAME ROUTE.

ALTERNATIVE: 1 ALTERNATIVE: 1

ACLEMENTS.

FROM APPROVED TAXI RANK A-RANK AT EMPANGENI TURN RIGHT INTO MAIN ROAD ON 184, TURN LEFT BIYELA STREET, TURN RIGHT BRYNE STREET
TO OK BAZAAR PICK AND DROP OFF, PROCEED TURN RIGHT TO MAXWELL STREET AT THE ROBOT, TURN LEFT TO MAIN ROAD 184, PROCEED AT THE
ROBOT (JOHN ROSS – HIGHWAY), TURN RIGHT TO JOIN KQ. PROCEED WITH NZ, TURN LEFT OFF RAMP TO JOIN P105 AT THE ROBOT, TURN LEFT HOZ,
TURN RIGHT INTO LINK ROAD, TURN LEFT INTO BALCOMB ROAD, THEN TURN RIGHT TO STANGER TAXI RANK AND RETURN WITH PASSENGERS USING THE SAME ROUTE.



LGKZNG13-2022-JUN

REGION: ALL

	1 Tovillee of Rwazulu-Natal			
1)	Application Number: APP0141531	2)	Gazette Number: LGKZNG13-2022-JUN	
3)	Applicant: ZS NINELA ID NO. 5511075580085 Association: WINKLESPRUIT TAXI OWNERS ASSOCIATION	4)	Applicant Address: 1762 KWAMAKHUTHA T/SHIP KWAMAKHUTHA AMANZIMTOTI 4126	
5)	Existing Licence Holder: MG KHABELA ID NO. 5012060778081	6)	Existing Licence Holder Address: PO BOX125 WINKLESPUIT 4145	
7)	Type of application: NORMAL TRANSFER	8)	Operating Licence Number: LGKZN1103000877	
9)	Vehicle Type: MINIBUS	10)	1 X 13 (SEATED) + 0 (STANDING)	
11)	Region: NINGIZMU 1			
12.1	2206LS2206K200050305 - KINGSWAY TO KINGSBURGH.			
	ALONG ROAD R603 LEFT INTO ALMOND ROAD LEFT INTO KINGSWAY ROAD INTO UMDONI GR, RIGHT INTO ALMOND ROAD, LEFT INTO KIN			
12.2	2206LS2206LS00050307 - WINKLESPRUIT TO DOONSIDE STATION FROM RANK INTO AND ALONG KINGSWAY ROAD TO ITS JUNCTION W STATION AND RETURN ALONG THE SAME ROUTE TO WINKELSPRUIT		T PLACE, PROCEEDING RIGHT INTO MAIN ROAD TO DOONSIDE	
12.3	2209WC2209WC00050308 - WINKLESPRUIT TO ISIPINGO (PROSPECTO	ON)		
	FROM THE WINKELSPRUIT TAXI RANK, INTO AND ALONG KINGSWAY ROAD (R02),BECOMING PROSPECTON ROAD, RIGHT INTO JOYNER ROAD, LEFT INTO THE AVENUE EAST BECOMING BALTEX ROAD, LEFT INTO JEFFLES ROAD, RIGHT OLD MAIN ROAD, RIGHT INTO JADWAT STREET, LEFT INTO KAJEE STREET RANK AND RETURN ALONG THE SAME ROUTE IN REVERSE.			
	ALTERNATIVE: LEFT JOYNER ROAD OFF RAMP FROM Nº INTO JEFFI OLD MAIN ROAD, RIGHT INTO JADWAT STREET, LEFT KAJEE STREET			
12.4	2206K62206K600051063 - WINKELSPRUIT TO ADAMS MISSION.			
	FROM RANK SITUATED IN THE CORNER OF WINKELSPRUIT ROAD (RITS JUNCTION WITH R603, LEFT INTO R603 TO ITS JUNCTION WITH PAND KWAMAKHUTHA ACCESS ROAD AND RETURN ALONG THE SAME	242 AND RIGHT	INTO RANK P242 TO ADAMS MISSION AT THE CORNER OF P242	
12.5	2206LS2206K600050302 - WINKELSPRUIT TO ADAMS MISSION.			
	ADAMS MISSION TAXI RANK: FROM RANK SITUATED IN THE CORNEF ALONG KINGSWAY ROAD TO ITS JUNCTION WITH 1803, LEFT INTO RE AT THE CORNER OF 1924 AND KWAMAKHUTHA ACCESS ROAD AND R	503 TO ITS JUNG	CTION WITH P242 AND RIGHT INTO RANK P242 TO ADAMS MISSION	
	DIPHINI TAXI RANK: FROM RANK SITUATED ON THE CORNER OF WIN KINGSWAY ROAD (R102) TO ITS JUNCTION WITH R603, LEFT INTO R60 PROCEED ON D995 INTO P242 WITH ITS JUNCTION WITH R603 AND R	03 TO ITS JUNC	TION WITH ROAD D995, RIGHT TO DIPHINI RANK ON D995,	
12.6	2206LS2206LS00050304 - MASHUWASE TAXI RANK FROM RANK SITUATED ON THE CORNER OF WINKELSPRUIT ROAD (F ITS JUNCTION WITH R603, LEFT INTO R603, LEFT INTO P197-3, RIGHT ROUTE IN REVERSE. OR			
	OH P197-3 TO KARRIDENE LEFT INTO LONG ROAD BECOMING LOWER IL CORNER WITH MAYORS MEWS. OR	LOVO ROAD, LE	EFT INTO WINKELSPRUIT ROAD TO WINKELSPRUIT RANK AT	
	FROM RANK INTO ROAD R603, RIGHT INTO P197-3, TO ITS JUNCTION P728 AT RANK AND RETURN ALONG THE SAME ROUTE OR ALTERNA WITH WINKELSPRUIT ROAD AT KARREDENE, LEFT INTO WINKELSPR	TIVELY P97-3 L	EFT INTO LONG ROAD, LOWER ILLOVO ROAD TO ITS JUNCTION	



LGKZNG13-2022-JUN REGION: ALL

| 12.7 | 2206LS2206LS00050309 - CONDITIONS/ RESTRICTIONS:

- 1.PASSENGERS MAY BE PICKED UP AND/OR SET DOWN ONLY AT DESIGNATED TAXI RANK OR TAXI STOP, WHICH SHALL EXCLUDE BUS STOPS.
- 2. ENTRY OR RANKING ON PRIVATE PROPERTY IS NOT PERMITTED WITHOUT WRITTEN PERMISSION OF THE LANDLORD, A COPY OF WHICH MUST BE SUPPLIED TO THE BOARD.
- 3. WITHOUT HAVING ENTERED INTO AN AGREEMENT WITH OTHER OPERATORS ON A COMMON ROUTE, AS CONTEMPLATED BY SECTION88(2)(B) OF ACT 22 OF 2000, THE PICKING UP OR SETTING DOWN OF PASSENGERS ON SUCH ROUTE IS NOT PERMITTED. A COPY OF SUCH AGREEMENT MUST BE SUPPLIED TO THE ROADD
- 4. AT RANKS, WHETHER ON STREET OR OFF STREET, ONLY THE TAXIS THAT CAN BE ACCOMODATED IN THE DEMARCATED AREA MAY OCCUPY THE RANK, EXCESS VEHICLES MUST HOLD ELSEWHERE AT DESIGNATED HOLDING AREAS.
- 5. RANK PERMITS OR LETTERS OF AUTHORITY MUST BE PRODUCED IN RESPECT OF ALL RANKS IN MUNICIPAL AREAS, IN PARTICULAR MAJOR TOWNS AND CITIES AND IN PARTICULAR INTER-PROVINCIAL DESTINATIONS.
- 6. THE ALLOCATION OF ANY ROUTE OR PORTION OF A ROUTE IS SUBJECT TO THE CONDITION THAT IT HAS BEEN APPROVED AND ALLOCATED IN GOOD FAITH AND THAT SUCH ROUTE WILL BE INVALID SHOULD IT TRANSPIRE THAT THE ROUTE OR PORTION THEREOF WILL, OR HAS CAUSED CONFLICT DUE TO IT HAVING BEEN APPROVED BASED ON INCORRECT OR FALSE INFORMATION SUPPLIED TO THE BOARD OR AS A RESULT OF AN ERROR. IN SUCH INSTANCE THE OPERATING LICENCE MUST BE RETURNED TO THE BOARD FOR CORRECTION.
- 7. THE VEHICLE MUST BE COVERED BY MOTOR VEHICLE INSURANCE AS WELL AS PERSONAL LIABILITY INSURANCE.



LGKZNG13-2022-JUN

REGION: ALL

Application Number: APP0141532 1)

Applicant: MJ ZWANE ID NO. 6107255714088 3)

Association: SIZWE TAXI ASSOCIATION

Existing Licence Holder: NOT APPLICABLE ID NO. NOT APPLICABLE 5)

Type of application: NEW OPERATING LICENCE 7)

Vehicle Type: MINIBUS 9)

11) Region: AMAJUBA

Gazette Number: LGKZNG13-2022-JUN 2)

Applicant Address: 4) PO BOX 50647 OSIZWENI 2952

Existing Licence Holder Address: NOT APPLICABLE 6)

Operating Licence Number: LGKZN0103000066 8)

1 X 15 (SEATED) + 0 (STANDING) 10)

2202BQ2202BQ00047492 - OSIZWENI TO NEWCASTLE - MADADENI

ALL SECTION AT OSIZWENI TOWNSHIP TO JOIN P483 AT JACKALSPAN PASSING EMPOMPINI TEKU KHUZANI THEN TURN RIGHT TO JOIN BR INTO MADADENI PASSING BREUERY THEN USE ANY OTHER AUTHORISED PUBLIC TRANSPORT ROUTE VIA MADADENI SHOPPING CENTER,AMAJUBA REGIONAL OFFICE USE ALL RANKING AND SHOPPING FACILITIES.

2202BQ2202BQ00047493 - OSIZWENI TO NEWCASTLE OSIZWENI TO NEWCASTLE AND RETURN 12.2

FROM OSIZWENI SECTION A, D&F VIA TOP RANK, WARD FIVE TOWARDS EMPOMPINI AND JOIN MAIN ROAD R83 JOIN N11 TURN RIGHT INTO ALLEN STREET TURN LEFT INTO KIRKLANDS STREET, TURN INTO VOORTREKKER STREET INTO NEWCASTLE TAXI RANK.

RETURN: SAME AS FORWARD ROUTE

RETURN: SAME AS FORWARD ROUTE
RESTRICTION: NO RESTRICTION TO AND FROM
B. FROM OSIZWENI SECTION C, D & F PASS MAKHANYA EMAFOUR, JAKKALSPAN AND JOIN R83 TURN N11, TURN RIGHT INTO ALLEN STREET LEFT
INTO KIRKLAND STREET, TURN RIGHT INTO VOORTREKKER STREET INTO NEWCASTLE TAXI RANK.
RETURN: SAME AS FORWARD ROUTE
RESTRICTION: NO RESTRICTION TO AND FROM.
C. FROM OSIZWENI SECTION C, D & F EMATHANGINI, EMAROMENI, ESITOLO, ESIMBOMVINI, XOLANI TOWARDS EMPOMPINI AND JOIN R83, TURN
RIGHT INTO HARDWICK STREET, LEFT INTO HARDING STREET, RIGHT INTO ALLEN STREET, LEFT INTO SUTHERLAND, TURN RIGHT INTO
VOORTREKKER STREET INTO NEWCASTLE TAXI RANK.
RETURN: SAME AS FORWARD ROUTE
RESTRICTION TO AND FROM
D.FROM OSIZWENI SECTION C.D &F PASS KHIJZANI. MANZANA. AND JOIN R83 THEN RIGHT INTO ASIPHEDE ROAD ALBERT WESSELS DOAD THEM.

HEST HICTION TO AND FROM
D.FROM OSIZWENI SECTION C,D &F PASS KHUZANI, MANZANA , AND JOIN P483,TURN RIGHT INTO ASIPHEPE ROAD,ALBERT WESSELS ROAD,TURN
RIGHT INTO HARDWICK STREET,LEFT INTO MURCHISON STREET,TURN RIGHT INTO VOORTREKKER STREET INTO NEWCASTLE TAXI RANK.
RETURN: SAME AS FORWARD ROUTE

RESTRICTION: NO RESTRICTION TO AND FROM E. FROM MNDOZO VIA DICKS, JOIN P483, TURN RIGHT INTO ASIPHEPHE ROAD, INTO ALBERT WESSELS STREET, TURN RIGHT INTO FARRADAY STREET, RIGHT INTO HARDWICK STREET, LEFT INTO MURCHISON STREET, TURN RIGHT INTO VOORTREKKER STREET INTO NEWCASTLE TAXI RANK RETURN: SAME AS FORWARD ROUTE
RESTRICTION: NO RESTRICTION TO AND FROM

12.3 2202BQ2202BQ00047494 - NEWCASTLE TO ERMELO

PROM NEWCASTLE TERMINUS TAXI RANK, INTO VOORTREKAAR, TURN LEFT INTO KIRKLAND STREET, TURN LEFT INTO ALLEN STREET, INTO P354T,INTO N11-4, PASS CHARLESTOWN, PASS VOLKRUST, PASS AMERSFORT ENTR WITH N1 ROAD TO ERMELO WITH KERK STREET AND TURN RIGHT INTO ERMELO TAXI RANK

12.4 2202BQ2202BQ00047496 - NEWCASTLE TO PONGOLA

22028020047496 - NEWCASTLE 10 PONGOLA FROM THE ACROSS TERMINUS STREET, INTO VOORTEKKER STREET, TURN LEFT TO KIRKLAND STREET, FROM NEWCASTLE TAXI RANK, PROCEED STRAIGHT ACROSS TERMINUS STREET, INTO VOORTEKKER STREET, TURN LEFT TO KIRKLAND STREET, TURN RIGHT TO ALLEN STREET, VIA ARBOR PARK SURBURB, TURN LEFT TO N1 TURN RIGHT TO PA86, VIA OSIZWENI TO UTRECHT, TURN RIGHT TO UTRECHT ROAD INTERSECTION ENTER P41 (R34), TURN LEFT AT BLOOD RIVER INTERSECTION INTO R34-3 (R33), VIA STILLWATER BP GARAGE, TURN RIGHT AT CROSS ROAD BEFORE VRYHEID INTO R328 (R33) VIA BHEKUZULU TOWNSHIP INTO P46 (R69), VIA LOUWSBURG, TURN LEFT AT ROASD INTERSECTION INTO P52-3 (R66), VIA MAGUDU, TURN LEFT TO N2 INTO PONGOLA TAXI RANK.

12.5

2202BQ2202BQ00047497 - NEWCASTLE TO JOHANNESBURG
FROM NEWCASTLE TAXI RANK, JOIN VOORTREKKER STREET, LEFT TO KIRKLAND STREET, TURN LEFT TO ALLEN STREET, TURN LEFT TO MI TO R23
UNTIL PIENAAR STREET, TURN LEFT TO ALLEN STREET, TURN LEFT TO N1 TO R23 UNTIL PIENAAR STREET IN VOLKRUST TURN LEFT INTO R23, PASS
GREYLINGSTRAD, BALFOUR, TURN RIGHT INTO N3, TURN INTO M2, OFF TO HARROW, INTO ANDERSON, TURN RIGHT TO RISSIK STREET, TURN RIGHT
TO DEVILLIERS, TURN LEFT INTO WANDERERS, INTO PARK CITY RANK.
RETURN JOUNEY
DEPART EROM APIC CITY DANK DEVILLIERS STREET, TURN LEFT INTO

DEPART FROM ARK CITY RANK, DEVILLIERS STREET, TURN LEFT HARRISON STREET, TURN RIGHT INTO COMMISSIONER STREET, TURN LEFT INTO SIMMOND STREET, INTO M2 EAST INTO N3 AND THEN CONTINUE WITH SAME ROUTE.

12.6

SIMMOND STREET, INTO M2 EAST INTO M3 AND THEN CONTINUE WITH SAME ROUTE.

2202BQ2202BQ00047502 - OSIZWENI TO NEWCASTLE - UTRECHT
(A) FROM OSIZWENI SECTION C,D&E VIA TOP RANK TOWARDS EMPOMPINI JOIN P483 ROAD VIA KUBEKA STAND ESHLAHLENI JACKALASPAN, DICKS TURN OFF MNDOZO SCHOOL KHUMALO STAND, ESITESHINI, RAUTMANS DAIRY STOP, ZIMBUTHU AREA STOP, KWACELE STOP VIA EITHER WHITE CITY EMADALENI TO UTRECHT TAXI RANK.
RETURN AS SAME AS FORWARD ROUTE.
RESTRICTION: NO RESTRICTION TO AND FROM.
(B) FROM OSIZWENI SECTION VIA MAKHANYA,EMA FOUR P483 ROAD VIA ENYONINI STOP,EMASANGWENI STOP DICKS BUS STOP,ZIMBUTB AREA VIA EITHER WHITE CITY OR EMADELENI UNTIL UTRECHT TAXI RANK.
RETURN: SAME AS FORWARD ROUTE.
RESTRICTION: NO RESTRICTION TO AND FROM.
(C) FROM OSIZWENI, C, D &E VIA TOP PANK,EMATHANGINI,EMAROMENI ESITOLO ESIBOMVU XOLANI TOWARDS EMPOMPINI VIA P483 ROAD TO DICK TURN OFF MNDOZO BUS STOP TO MADELENI UNTIL UTRECHT TAXI RANK.
RETURN: SAME AS FORWARD ROUTE.

RESTRICTION: NO RESTRICTION TO AND FROM.
(D)FROM OSIZWENI SECTION C,D &E VIA KHUZANI,MANZANA & JOIN MAIN ROAD TO P483 DICKS TURN OFF MNDOZO BUS STOP ZIMBUTHU
AREA,KWACELE STOP VIA WHITE CITY OR EMADELENI UNTIL UTRECHT TAXI RANK.
RETURN:SAME AS INWARD ROUTE.

RESTRICTION: NO RESTRICTION TO AND FROM.

12.7

2202BQ2202BQ00047503 - NEWCASTLE TO PIET RETIEF FROM NEWCASTLE TAXI RANK, INTO TERMINUS STREET, TURN RIGHT TO VOORTRKKER STREET, TURN LEFT TO KIRKLAND STREET,TURN LEFT TO ALLEN STREET, TURN LEFT TO N11, PASS CHARLESTORM, INTO LANGSNEK STREET AT VOLKRUST, TURN RIGHT AT DE KOCK STREET INTO **B**43, PASS VUKUZAKHE TOWNSHIP INTO VAN REBECK STREET AT WAKKERSTROOM, TURN LEFT TO KRUGER STREET INTO **B**43, PASS DURKERS DORP (MAPOLA) INTO KERK STREET AT PIET RETIEF, TURN RIGHT TO ZUIDEND STREET, TURN LEFT INTO WESTEND STREET, INTO PIET RETIEF TAXI RANK.



LGKZNG13-2022-JUN REGION: ALL

12.8

2202BO2202BQ00047504 - NEWCASTLE TO DURBAN FROM NEWCASTLE TAXI RANK VOORTREKKER STREET TURN TO KIRKLAND STREET, TURN TO ALLEN STREET TURN TO N1, BYPASS LADYSMITH, ESTCOURT, MOOIRIVER, PIETERMARITZBURG DROP PASSENGER AT PINETOWN.



LGKZNG13-2022-JUN

REGION: ALL

Application Number: APP0141534 1)

Applicant: BJ MAKHATHINI 3) ID NO. 4609150491086

Association: WILLOWFONTEIN TAXI ASSOCIATION

Existing Licence Holder: NOT APPLICABLE 5)

ID NO. NOT APPLICABLE

Type of application: NEW OPERATING LICENCE 7)

Vehicle Type: MINIBUS 9)

11) Region: UMGUNGUNDLOVU

Gazette Number: LGKZNG13-2022-JUN 2)

Applicant Address: 4) P O BOX 1159 PIETERMARITZBURG KWA-ZULU NATAL 3201

Existing Licence Holder Address: 6)

Operating Licence Number: LGKZN0403001270 8)

10) 1 X 15 (SEATED) + 0 (STANDING)

12.1 22068T22068T00137067 - WILLOWFONTEIN TO SLATTER STREET - PMB

KWANDLOVU

INMOUND
INBOUND
FROM (ORIGIN): WILLOWFONTEIN TAXI TERMINUS-WILLOWFONTEIN/2356 (KPE0061)
TO (DESTINATION): SLATTER STREET TAXI TERMINAL (KP@023)
ROUTE: WILLOWFONTEIN,N48,UNNAMED ROAD,UNNAMED ROADN48, WILLOWFONTEIN, F.J.SITHOLE. SUTHERLAND MOSES MABHIDA (EDENDALE),
LANGALIBALELE, RETIEF, PIETERMARITZ SLATTER.

OUTBOUND:

OOTDOORD.
FROM (ORIGIN): SLATTER STREET TAXI TERMINAL (KPŒ023)
TO (DESTINATION): WILLOWFONTEIN TAXI TERMINUS-WILLOWFONTEIN/Z356 (KPE0061)
ROUTE: PIETERITZ, PINE, MOSES MABHIDA (EDENDALE, SUTHERLANS, F.J.SITHOLE, WILLWOFONTEIN.

ALTERNATIVE ROUTING: OUTBOUND A: PIETERMARITZ, WEST STREET BUS/TAXI STATION, WEST, JABU NDLOVU (LOOP)MOSES MABHIDA (EDENDALE), SUTHERLAND, F.J.SITHOLE, WILLOWFONTEIN

B.PIETERMARIZ, WEST STREET BUS/TAXI STATION, WEST BURGER, MOSES MABHIDA (EDENDALE SUTHERLAND, F.J.SITHOLE WILLOWFONTEIN C: PIETERMARITZ. WEST STREET BUS/TAXI STATION. WEST PRINCE ALFRED. CAMPSDRIFT. MOSES MABHIDA (EDENDALE) SUTHERLAND, F.J.SITHOLE C. PIETEMMANTIZ, WEST STREET BUSHAXI STATION, WEST PRINCE ALFRED, CAMPSURIFT, MUSES MADRIDA (EDENDALE) SUTRENLAND, P.J. STRIO WILLOWFONTEIN ROAD AND F.J. SITHOLE ROAD (FROM NO TO SUNDERLAND ROAD), ONLY OFF-LOADING OF PASSENGERS IS PERMITTED.

THE LOADING OF PASSENGERS ALONG THIS SECTION OF THE ROUTE IS NOT PERMITTED. SPECIAL CONDITIONS: DISPUTES AGAINST WILLOWFONTEIN TAXI ASSOCIATION:NONE.

12.2 22068T22068T00137068 - WILLOWFONTEIN TO SLATTER STREET - PMB

PHUPHA

INBOUND

INBOUND:
FROM (ORIGIN): WILLOWFONTEIN TAXI TERMINUS - WILLOWFONTEIN/ Z356 (KPE0061)
TO: (DESTINATION): SLATTER STREET TAXI TERMINAL (KPQ023) ROUTE: WILLOWFONTEIN, Z211 RETURN Z211, WILLOWFONTEIN, F.J.SITHOLE, SUTHERLAND, MOSES MABHIDA (EDENDALE), LANGALIBALELE (LONGMAKERT), RETIEF, PIETERMARITZ, SLATTER.

OUTBOUND:

OUTDOMD:
FROM (ORIGIN): SLATTER STREET TAXI TERMINAL (KPŒ023)
TO (DESTINATION): WILLOWFONTEIN TAXI RANK TERMINUS - WILLOWFONTEIN/Z356 (KPE0061) ROUTE: PIETERMARITZ, PINE, MOSES MABHIDA (EDENDALE), SUTHERLAND, F.J. SITHOLE, WILLOWFONTEIN.
ALTERNATIVE ROUTING:

OUTBOUND

OU BOUND

A: PIETERMARITZ, WEST STREET BUS/TAXI STATION, WEST, JABU NDLOVU (LOOP), MOSES MABHIDA (EDENDALE), SUTHERLAND, F. J. SITHOLE, WILLOWFONTEIN.

B: PIETERMARITZ, WEST STREET BUS/TAXI STATION, WEST, BURGER, MOSES MABHIDA (EDENDALE), SUTHERLAND, F. J. SITHOLE, WILLOWFONTEIN.

C: PIETERMARITZ, WEST STREET BUS/TAXI STATION, WEST, PRINCE ALFRED, CAMPDRIFTT, MOSES MABHIDA (EDENDALE) SUTHERLAND

G. PIETENMARITE, WEST STREET BOST RATISTANT STATION, WEST, THINGE ALT TED, CAMIL BRIEFT, MOSES MARINER (EDENGALE) SOTTIES.

RESTRICTIONS:
ALONG WILLOWFONTEIN ROAD AND F.J.SITHOLE AND F.J.SITHOLE ROAD (FROM NO TO SUTHERLAND ROAD), ONLY OFF-LOADING OF PASSENGERS IS PERMITTED. THE LOADING OF PASSENGERS ALONG THIS SECTION OF THE ROUTE IS NOT PERMITTED.

22068T22068T00137069 - WILLOWFONTEIN TO SLATTER STREET - PMB 12.3

TOMU

INBOUND:

FROM (ORIGIN): WILLOWFONTEIN TAXI TERMINUS - WILLOWFONTEIN/Z356 (KPE0061)
TO (DESTINATION): SLATTER STREET TAXI TERMINAL (KP@023) ROUTE: Z356, Z371, Z381, V359, Z356, WILLOWFONTEIN, F.J.SITHOLE, SUTHERLAND, MOSES MABHIDA (EDENDALE), LANGALIBALELE (LONGMARKET), RETIEF, PIETERMARITZ, SLATTER

FROM (ORIGIN): SLATTER STREET TAXI TERMINAL (KPC0023)
TO (DESTINATION): WILLOWFONTEIN TAXI TERMINUS - WILLOWFONTEIN/Z356 (KPE0061) ROUTE: PIETERMARITZ, PINE, MOSESE MABHIDA (EDENDALE), SUNDERLAND, F.J.SITHOLE WILLOWFONTEIN
ALTERNATIVE ROUTING:
OUTBOUND

A: PIETERMARITZ, WEST, STREET BUS/ TAXI STATION, WEST, JABU NDLOVU (LOOP) MOSES MABHIDA (EDENDALE), SUTHERLAND, F.J.SITHOLE WILLOWFONTEIN

WILLOWFONTEIN

B: PIETERAMRIITZ, WEST STREET BUS/ TAXI STATION, WEST BURGER, MOSES MABHIDA (EDENDALE), SUTHERLAND, F.J.SITHOLE, WILLOWFONTEIN

C: PIETERMARIITZ, WEST STREET BUS/ TAXI STATION, WEST, PRINCE ALFRED, CAMPDRIFT, MOSES MABHIDA (EDENDALE)SUTHERLAND, F.J.SITHOLE, WILLOWFONTEIN

RESTRICTIONS: ALONG WILLOWFONTEIN ROAD AND F.J.SITHOLE ROAD (FROM N10 TO SUNTHERLAND ROAD) ONLY OFF-LOADING OF PASSENGERS IS PERMITTED. THE LOADING OF PASSENGERS ALONG THIS SECTION OF THE ROUTE IS NOT PERMITTED.



LGKZNG13-2022-JUN **REGION: ALL**

12.4 22068T22068T00137070 - WILLOWFONTEIN TO SLATTER STREET - PMB

INBOUND.

WILLOWFONTEIN TAXI TERMINUS / 2356 (KPE0061) TO SLATTER STREET.
FROM WILLOWFONTEIN TAXI TERMINUS N48, Z255,Z248, WILLOWFONTEIN, F.J.SITHOLE, SUNDERLAND, MOSES MABHIDA (EDENDALE),
LANGALIBALELE (LONGMARKET, RETIEF, PIETERMARITZ, SLATTER STREET.

FROM SLATTER STREET TAXI TERMINAL (KPC0023)ROUTE: PIETERMARITZ, PINE, MOSES MABHIDA (EDENDALE) SUTHERLAND, F.J.SITHOLE, WILLOWFONTEIN TAXI TERMINUS.

ALTERNATIVE ROUTING.

A. PIETERMARITZ, WEST STREET BUS/TAXI STATION, WEST, JABU NDLOVU, WEST, JABU NDLOVU(LOOP), MOSES MABHIDA (EDENDALE) SUNDERLAND F.J.SITHOLE, WILLOWFONTEIN, 2248, Z272, Z255, N48, WILLOWFONTEIN B. PIETERMARITZ, WEST STREET BUS / TAXI STATION, WEST BURGER, MOSES MABHIDA (EDENDALE, SUTHERLAND, F.J. SITHOLE, WILLOWFONTEIN, Z248, Z272, Z255, N48, WILLOWFONTEIN, D. PIETERMARITZ, WEST STREET BUS/TAXI STATION, WEST, PRINCE ALFRED, CAMPSDRIFT, MOSES MABHIDA (EDENDALE)SUTHERLAND, F.J. SITHOLE

WILLOWFONTEIN.

RESTRICTIONS

ALONG WILLOWFONTEIN ROAD AND F.J. SITHOLE ROAD (FROM10H00 ON SUTHERLAND ROAD) ONLY OFF-LOADING OF PASSENGERS IS PERMITTED.THE LOADING OF PASSENGERS ALONG THIS SECTION OF THE ROUTE IS NOT PERMITTED. SPECIAL CONDITIONS: DISPUTES AGAINST WILLOWFONTEIN TAXI ASSOCIATION.

12.5 22068T22068T00137066 - WILLOWFONTEIN TO SLATTER STREET - PMB

KHUZWAYO

FROM WILLOWFONTEIN TAXI TERMINUS / Z356 (KPE0061) TO SLATTER STREET TAXI TERMINAL(KPC0023).

FROM WILLOWFONTEIN, Z248, Z290 RETURN Z290, Z248, WILLOWFONTEIN F.J. SITHOLE, SUTHERLAND, MOSES MABHIDA (EDENDALE) LANGALIBALELE (LONGMARKET) RETIEF, PIETERMARITZ, SLATTER.

OUTBOUND.

FROM SLATTER STREET TAXI TERMINAL(KPC0023) TO WILLOWFONTEIN TAXI TERMINUS / Z356 (KPE0061).

FROM SLATTER STREET, PIETERMARITZ, PINE, MOSES MABHIDA (EDENDALE) SUTHERLAND, F.J. SITHOLE, WILLOWFONTEIN.

ALTERNATIVE ROUTING.

OUTBOUND.

A. PIETERMARITZ, WEST STREET BUS/TAXI STATION, WEST, JABU NDLOVU (LOOP) MOSES MABHIDA (EDENDALE), SUNDERLAND,F.J. SITHOLE, WILLOWFONTEIN

WILLOWFONTEIN
B. PIETERMARITZ, WEST STREET BUS/TAXI STATION, WEST, BURGER, MOSES MABHIDA (EDENDALE), S UTHERLAND, F.J. SITHOLE, WILLOWFONTEIN
C. PIETERMARITZ, WEST STREET BUS/TAXI STATION, WEST, PRINCE ALFRED, CAMPDRIFT, MOSES MABHIDA (EDENDALE) SUTHERLAND. F.J.SITHOLE, WILLOWFONTEIN.

RESTRICTIONS: ALONG WILLOWFONTEIN ROAD AND F.J. SITHOLE ROAD (FROM10HOO ON SUTHERLAND ROAD), ONLY OFF LOADING OF PASSENGERS IS PERMITTED. THE LOADING OF PASSENGERS ALONG THIS SECTION OF THE ROUTE IS NOT PERMITTED. SPECIAL CONDITIONS: DISPUTES AGAINST WILLOWFONTEIN TAXI ASSOCIATION.



REGION: ALL

LGKZNG13-2022-JUN

Application Number: APP0141549 1)

Applicant: SG KHUMALO 3) ID NO. 9002275892088

Association: GREYS & CHASEVALLEY TAXIS ASSOCIATION

Existing Licence Holder: BR KHUMALO 5)

ID NO. 6603031085082

Type of application: RENEWAL AND DECEASED TRANSFER 7)

Vehicle Type: MINIBUS 9)

11) Region: UMGUNGUNDLOVU

Gazette Number: LGKZNG13-2022-JUN 2)

Applicant Address: 4) 2220 KWAPATA LOCATION KWAPATA PIETERMARITZBURG

3201

Existing Licence Holder Address: 8 STOTT RD PRESTBURY 6) **PIETERMARITZBURG**

Operating Licence Number: LGKZN0403001802 8)

1 X 15 (SEATED) + 0 (STANDING) 10)

12.1 2100GG2100GG00047282 - OAK PARK TO FREEDOM SQUARE

OAK PARK FROM (ORIGIN): OAK PARK TERMINUS - TOWN BUSH/IRELAND (KPP0083). TO (DESTINATION): FREEDOM SQUARE TAXI TERMINUS NO:1-OFF

OAR PARK FOUND (ORIGIN), OAR PARK TERMINOS - TOWN BUSH/INELAND (KPRUSS). TO (DESTINATION), PREEDUN SQUARE TAXT TERMINOS NOT-O LONGMARKET (KPC0007).

FORWARD ROUTE: IRELAND, L.KENNETH, R.MATHEW BARON, R.IRELAND, L.TOWN BUSH, L.MCCARTHY (CASCADES SHOPPING CENTER), RETURN MCCARTHY, L.TOWN BUSH, BECOMES CHATTERTON, L.VICTORIA, R.RETIEF, R.PIETERMARITZ, L.BOSHOF, R.CHURCH, L.OLD MARKET.

RETURN ROUTE: LONGMARKET, L.BOSHOF, BECOMES CHATTERTON, BECOMES TOWN BUSH, R.MCCARTHY (CASCADES SHOPPING CENTER), RETURN MCCARTHY, R.TOWN BUSH.

12.2 2100GG2100GG00047283 - CHASE VALLEY TO FREEDOM SQUARE

CHASE VALLEY TERMINUS - OLD TOM MORRIS (KPR0046) TO FREEDOM SQUARE TAXI TERMINUS NO.1-OFF LONGMARKET STREET.

FOWARD ROUTE:

OLD TOM MORRIS, LEFT CHASE VALLEY, RIGHT MCCARTHY (CASCADES SHOPPING CENTRE), LEFT TOWN BUSH, BECOMES CHATTERTON, LEFT VICTORIA, RIGHT RETIEF, RIGHT PIETERMARITZ, LEFT BOSHOFF, RIGHT CHURCH, LEFT OLD MARKET.

RETURN ROUTE: LONGMARKET, LEFT BOSHOFF, BECOMES CHATTERTON, RIGHT ARMITAGE, LEFT SANCTUARY, LEFT CONNOR, RIGHT CHASE VALLE RIGHT OLD TOM MORRIS

12.3 2100GG2100GG00047284 - MONTROSE TO FREEDOM SQUARE

> MONTROSE FROM (ORIGIN): MONTROSE TERMINUS - DUNCAN MCKENZIE/COUNTRY CLUB (KPR0186). TO (DESTINATION): FREEDOM SQUARE TAXI TERMINUS NO.1 - OFF LONGMARKET (KPC0007).

FOWARD ROUTE: DUNCAN MCKENZIE, L.FRANCES STANILAND - PROCEED VIA FRANCES STANILAND OR BRAITHWAITE - FANCES STANILAND, NEEDEN, TOWN BUSH, BECOMES CHATTERTON, VICTORIA, RETIEF, PIETERMARITZ, BOSHOFF, CHURCH, OLD MARKET.

RETURN ROUTE: LONGMARKET, L.BOSHOFF, BECOMES CHATTERTON, BECOMES TOWN BUSH, L.CRAIGIE, R.FANCES STANILAND, R.DUNCAN

2100GG2100GG00047285 - ATHLONE TO FREEDOM SQUARE 12.4

ATHLONE FROM (ORIGIN): TOWN BUSH ROAD - VICINITY GREYS HOSPITAL (KPR050). TO (DESTINATION): FREEDOM SQURE TAXI TERMINAL NO.1 - OFF LONGMARKET (KPC007)

FORWARD ROUTE TOWN BUSH, LEFT MONTGOMERY, LEFT CATER (CATER HIGH SCHOOL), RETURN CATER, LEFT MONTGOMERY (TOWN HILL POLICE STATION), RETURN MONTGOMERY, LEFT TOWN BUSH, BECOMES CHATTERTON, LEFT VICTORIA, RIGHT RETIEF, RIGHT PIETERMARITZ, LEFT BOSHOFF, RIGHT CHURCH, LEFT OLD MARKET.

RETURN ROUTE:

ONGMARKET, LEFT BOSHOFF, BECOMES CHATTERTON, BECOMES TOWN BUSH.

2100GG2100GG00047286 - TOWN HILL HOSPITAL TO FREEDOM SQUARE

FROM TOWN HILL HOSPITAL - OFF HYSLOP (KPR0187). TO FREEDOM SQUARE TAXI TERMINAL NO.1, OFF LONGMARKET (KPC0007).

FORWARD ROUTE: UN-NAMED ROAD, LEFT HYSLOP, RIGHT CHATTERTON, LEFT VICTORIA, RIGHT RETIEF, RIGHT PIETERMARITZ, LEFT BOSHOFF, RIGHT CHURCH, LEFT OLD MARKET.

RETURN ROUTE

LONGMARKET, LEFT BOSHOFF, BECOMES CHATTERTON, LEFT HYSLOP, RIGHT UN-NAMED ROAD.



LGKZNG13-2022-JUN

REGION: ALL

Application Number: APP0141550 1)

Applicant: SM GULIWE 3)

ID NO. 5805045751085 Association: NONGOMA TAXI ASSOCIATION

Existing Licence Holder: NOT APPLICABLE 5)

ID NO. NOT APPLICABLE

Type of application: NEW OPERATING LICENCE

Vehicle Type: MINIBUS 9)

Region: ZULULAND 11)

Gazette Number: LGKZNG13-2022-JUN

Applicant Address: 4) PO BOX 1851 NONGOMA

3950

2)

Existing Licence Holder Address: 6) NOT APPLICABLE

Operating Licence Number: LKNKZN0125452 8)

1 X 14 (SEATED) + 0 (STANDING) 10)

12.1 22076121004B10050355 - NONGOMA TO DURBAN

> FROM AN APPROVED NONGOMA TAXI RANK, TURN RIGHT TO NONGOMA MAIN ROAD INTO 166, PROCEED ALONG R66 AND PASS ULUNDI AND MELMOTH (NO DROP OR PICK UP WILL BE MADE). PROCEED INTO R34 AND PASS NDUNDULU AND TURN RIGHT INTO R66 AND PASS ESHOWE. FROM ESHOWE TOWN TURN LEFT TO TOTAL GARAGE (WHICH IS REFRESHMENT AREA. NO DROP OR PICK UP WILL BE MADE). PROCEED ALONG 166 AND PASS GINGINDLOVU (NO DROP OR PICK UP WILL BE MADE), AND PROCEED TO DOKODWENI 12 ON-RAMP TURN RIGHT AND JOIN 12 TOLL ROAD, PASS THROUGH UMVOTI PLAZA AND PASS BALLITO AND TURN INTO RIGHT INTO RIGHT INTO RIGHT INTO SOLDIERS WAY (DROP OFF AT THE KINGS GATE), TURN RIGHT INTO LEOPOLD ROAD REACHING WARWICK AVENUE, TURN RIGHT AND (DROP CAN BE MADE AT MARKET, NO PICK-UPS, PROCEED TO ALBERT ROAD AND TURN RIGHT TO UMNGENI ROAD, AND EXIT LEFT TO OSBORNE STREET AT THE APPROVED TAXI RANK. OFF LOAD, LOAD AND RETURN ALONG THE FORWARD ROUTE IN

ALTERANTIVE ROUTE

FROM APPROVED TAXI RANK IN NONGOMA FOLLOW ROUTE AS PER NO1 ABOVE UP TO BALLITO, PROCEED ALONG Nº TOLL ROAD THROUGH UMVOTI PLAZA AND EXIT TO RI02 AT THE GATEWAY MALL TO UMNGENI ROAD, TURN LEFT AND DROP OFF AT THE DURBAN STATION, PROCEED TO LEOPOLD ROAD AND DROP OFF AT KINGS GATE AND PROCEED ALONG AS DETAILED ABOVE.

FROM APPROVED TAXI RANK IN NONGOMA PROCEED TO NOTOLL ROAD, EXITING LEFT INTO NO PROCEED ALONG NO EXIT TO MICE DROP-OFF AT ENGEN GARAGE, CROSS OVER TO WARWICK AVENUE, INTO ALICE ROAD (DROP WILL BE MADE AT GREY STREET), PROCEED TO AN APPROVED RANK AT OSBORNE STREET AND RETURN ALONG ROUTE NUMBER1 ABOVE.

12.2 2207612202BQ10050359 - NONGOMA TO NEWCASTLE

FROM NONGOMA TAXI RANK, TURN LEFT INTO F618, PROCEED ALONG R618 TO NGOME (DROP ONLY), AND TURN LEFT INTO F69, AND CROSS OVER TO R33 ALONG VRYHEID. PROCEED ALONG R33 AND BLOOD RIVIER T-JUNCTION TURN RIGHT INTO R34 PROCEED ALONG R34 TO UTRECHT (DROP CAN BE MADE ONLY). PROCEED ALONG R34 AND PASS OSIZWENI AND MADADENI (NO DROP ONLY) AND PROCEED TO NEWCASTLE, INTO NEWCASTLE TAXI RANK. OFF LOAD, LOAD AND RETURN ALONG THE FORWARD ROUTE IN REVERSE.

12.3 2207612207J510050360 - NONGOMA TO VRYHEID

> FROM NONGOMA TAXI RANK, TURN LEFT INTO P618, PROCEED ALONG R618 TO NGOME (DROP CAN BE MADE ONLY), PROCEED ALONG R618 AND TURN LEFT INTO R69, PROCÉED ALONG TO VRYHEID TAXI RANK. OFFLOAD, LOAD AND RETURN ALONG FORWARD ROUTE IN REVERSE

12.4 22076|22076|00050361 - NONGOMA TO PONGOLA

FROM NONGOMA TAXI RANK, TURN RIGHT INTO F66, PROCEED ALONG F66 AND PASS MAHLANGASI (DROP CAN BE MADE), AND PROCEED TO MAGUDU ALONG F66, AT THE T JUNCTION TURN LEFT ALONG № ROAD, ENTERING TOWN, AND TURN RIGHT TO THE APPROVED TAXI RANK IN PONGOLA. OFF-LOAD, LOAD AND RETURN ALONG FORWARD ROUTE IN REVERSE.

22076I22077Z10050362 - NONGOMA TO MKHUZE

FROM NONGOMA TAXI RANK, TURN LEFT TO MAIN ROAD AND PROCEED TO THE JUNCTION AND TAKE RIGHT ALONG **18**18 AT SIPHAMBANWENI, TURN LEFT ALONG P234, AND PASS EKUTHOKOZENI (PICK-UPS IS MADE SUBJECT TO CONDITIONS BELOW), PROCEED ALONG P234 TO N2 AND CROSS OVER TO N2 TO MKHUZE MAIN ROAD AND TURN LEFT TO APPROVED TAXI RANK AT MKHUZE. OFFLOAD AND LOAD RETURN ALONG THE FORWARD ROUTE IN REVERSE.

12.6 22076I2207XJ10050363 - NONGOMA TO EMPANGENI

> FROM NONGOMA TAXI RANK TURN LEFT TO THE MAIN ROAD AT THE JUNCTION TURN RIGHT ALONG 1818, AND PASS ALONG BUXEDEN AND HLABISA (NO PICK AND DROP MADE), PROCEED TO MATUBATUBA, AT THE 12 JUNCTION, TURN RIGHT INTO N2 AND PROCEED TO RICHARDS BAY (DROP IS MADE, NO PICK UPS). PROCEED ALONG 1834 TO EMPANGENI AND DROP OFF ONLY PASSENGERS ATB' RANK AND PROCEED TO 'A' RANK. OFF-LOAD, LOAD AND RETURN ALONG THE FORWARD ROUTE IN REVERSE.

ALTERNATIVE ROUTE
FROM NONGOMA TAXI RANK, TURN RIGHT ALONG F66 AND PASS ULUNDI (NO PICK OR DROP) AND PROCEED TO MELMOTH ALONG F66 AND DROP
WILL BE MADE ONLY. PROCEED ALONG F84 TO NDUNDULU (DROP ONLY), AND PROCEED ALONG F84 TO EMPANGENI. OFFLOAD AND LOAD AT
EMPANGENI'A' RANK AND RETURN ALONG THE FORWARD ROUTE IN REVERSE.

12.7 22076I11008Z10050364 - NONGOMA TO JOHANNESBURG

> FROM NONGOMA APPROVED TAXI RANK. TURN LEFT AT JUNCTION, TURN RIGHT INTO 1818, PROCEED ALONG R618 INTO R69, PROCEED ALONG R69 FROM NONGOMA APPROVED TAXI HANK, TURN LEFT AT JONG TION, TORIN RIGHT INTO BIRS, PROCEED ALONG HIS BIND HIS PROCEED ALONG HIS AND PASS VEYHEID AND PASS OVER INTO R33; AT BLOOD RIVIER T JUNCTION TURN RIGHT INTO BIS, AND PASS UTRECHT AND NEWCASTLE (NO PICK UP OR DROP WILL BE MADE). AT NEWCASTLE TURN RIGHT INTO N.1. PROCEED ALONG N.11 TO VOLKRUST (REFRESHMENT POINT) (NO PICK UP PICK), TURN LEFT INTO R23 AND PROCEED TO STANDERTON, HEIDELBERG AND BALFOUR (DROP CAN BE MADE, NO PICKS UPS), AND PROCEED INTO N.3 SUBWAY AND TURN RIGHT INTO N.5. PROCEED ALONG N.5 TO JOHANNESBURG, AND PASS BOKSBURG, VOSLOORUS (NO PICK OR DROP) AND TURN LEFT INTO M.2. PROCEED ALONG M.5 AND TURN LEFT INTO M.5. PROCEED ALONG M.5 TO JOHANNESBURG, AND PASS BOKSBURG, VOSLOORUS (NO PICK OR DROP) AND TURN LEFT INTO M.5. PROCEED ALONG M.5. AND TURN LEFT INTO M.5. AND TURN LEFT INTO M.5. PROCEED ALONG M.5. AND TURN LEFT INTO M.5

12.8 22076I22076I00050365 - NONGOMA TO UMFOLOZ

> FROM APPROVED TAXI RANK IN NONGOMA, TURN RIGHT INTO 166, PROCEED ALONG 166 AND PASS HOLINYOKA (DROPPING ONLY), TURN LEFT TO L428 TO EZIMPISINI AREA (DROPPING ONLY) AND RETURN TO 166, PROCEEDING ALONG 166 TO DENGE AREA (DROP ONLY), TURN RIGHT INTO DI819 TO KWA-MINYA AREA, INTO 1618, TURN RIGHT TO NONGOMA TOWN2 INTO 166 AND PROCEED TO KWA-GOMONDO AREA, TURN LEFT ALONG DI818 AND PROCEED TO KWAMPUNZA AREA AND RETURN TO 166. PROCEED ALONG 166 TO ESIGANGENI AREA AND TURN RIGHT INTO DI821 TO PHANGODE AND RETURN TO 166. PROCEED ALONG 167 TURN LEFT INTO 1703 TO MATHENI AREA AND UKHUKHO AND RETURN TO R66. PROCEED ALONG R66 TO KWA-MUSI AREA AND TO MFOLOZI APPROVED TAXI RANK AND RETURN ALONG THE FORWARD ROUTE IN REVERSE



REGION: ALL

LGKZNG13-2022-JUN

12.9 22076122076100050366 - NONGOMA TO MAPHOPHOMA

> FROM APPROVE. TAXI RANK IN NONGOMA . TURN LEFT INTO MAIN ROAD. INTO ESIKHALENI AREAS TURN LEFT INTO 🛭 810 TO MAPHOPHOMA. TURN LEFT INTO D1855 TO EKUVUKENI AREA AND RETURN BACK INTO D1810. PROCEED ALONG D1810 AND TURN RIGHT INTO D1853 TO SHELEZA AND PASS MPUMALANGA AREA AND RETURN BACK INTO D1810. PROCEED ALONG D1810 AND TURN LEFT INTO D1903 TO DABHAZI AREA AND RETURN BACK INTO D1810. PROCEED ALONG D1810 AND PASS HLABISA AND PROCEED TO MAPHOPHOMA APPROVED TAXI RANK. OFFLOAD, LOAD AND RETURN ALONG THE FORWARD ROUTE IN REVERSE.

12.10 22076122076100050367 - NONGOMA TO BUXEDEN

FROM APPROVED TAXI RANK IN NONGOMA, INTO P618, AT ESIPHAMBANWENI TURN RIGHT INTO D1801 TO ESIKHOKHWANENI, TURN RIGHT INTO P618. AT ODUSHWINI AREA TURN RIGHT INTO D1856 TO ESIDINSINI AND PASS NJAMPELA AREA INTO D1810, TURN RIGHT INTO R66 INTO NONGOMA MAIN ROAD.

FROM APPROVED TAXI RANK IN NONGOMA UP TO 16:18 PROCEED TO DUSHWINI, TURN LEFT INTO D1857 TO DONGOTHULI AREA, AND RETURN BACK TO R618 AND PROCEED TO ESINKONKONKO AREA, TURN LEFT INTO D2032 TO MTHWADLANA AREA AND RETURN BACK INTO R618 TO BUXEDEN TAXI RANK. OFFLOAD, LOAD AND RETURN ALONG THE FORWARD ROUTE IN REVERSE.

12.11 22076I22076I00050368 - NONGOMA TO USUTHU

> FROM APPROVED TAXI RANK IN NONGOMA TURN LEFT INTO R66, AT ESIGANGENI AREA TURN RIGHT TO D1821 TO PHANGODE, TURN RIGHT INTO D1820 TO USUTHU APPROVED TAXI RANK. OFFLOAD, LOAD AND RETURN ALONG THE FORWARD ROUTE IN REVERSE

22076I22076I00050373 - CONDITIONS/RESTRICTIONS

- 1. PASSENGERS MAY BE PICKED UP AND/OR SET DOWN ONLY AT DESIGNATED TAXI RANK OR TAXI STOP, WHICH SHALL EXCLUDE BUS STOPS.
- 2. ON THE INBOUND TRIP TO DURBAN, VOSLOORUS, NEWCASTLE, LADYSMITH, EMPANGENI, MANDINI AND ULUNDI, NO PASSENGERS MAY BE PICKED UP END ROUTE FROM LEAVING THE MAGISTERIAL OF NONGOMA UNTIL REACHING THE DESTINATION RANK.
- 3. ON THE RETURN TRIP TO NONGOMA, NO PASSENGERS MAY BE SET DOWN UNTIL REACHING THE MAGISTERIAL DISTRICT OF NONGOMA.
- 4. ENTRY OR RANKING ON PRIVATE PROPERTY IS NOT PERMITTED WITHOUT PERMISSION OF THE LANDLORD, A COPY OF WHICH MUST BE SUPPLIED TO THE BOARD BEFORE ISSUE OPERATING LICENCE.
- 5. WITHOUT HAVING ENTERED INTO AN AGREEMENT WITH OTHER OPERATORS ON A COMMON ROUTE, AS CONTEMPLATED BY SECTION§8 (2) (B) OF ACT 22 OF 2000, THE PICKING UP OR SETTING DOWN OF PASSENGERS ON SUCH ROUTE IS NOT PERMITTED. A COPY OF SUCH AGREEMENT MUST BE SUPPLIED TO THE BOARD.
- 6. AT RANKS, WHETHER ON STREET OR OFF-STREET, ONLY THE TAXIS THAT CAN BE ACCOMMODATED IN THE DEMARCATED AREA MAY OCCUPY TH RANK, EXCESS VEHICLES MUST HOLD ELSEWHERE AT DESIGNATED HOLDING AREAS
- RANK PERMITS OR LETTERS OF AUTHORITY MUST BE PRODUCED IN RESPECT OF ALL RANKS IN MUNICIPAL ARREARS, IN PARTICULAR MAJOR TOWNS AND CITIES.
- 8. THE ALLOCATION OF ANY ROUTE OR PORTION OF A ROUTE IS SUBJECT TO THE CONDITION THAT IT HAS BEEN APPROVED AND ALLOCATED IN GOOD FAITH AND THAT SUCH ROUTE WILL BE INVALID SHOULD IT TRANSPIRE THAT THE ROUTE OR PORTION THEREOF WILL, OR HAS CAUSED CONFLICT DUE TO IT HAVING BEEN APPROVED BASED ON INCORRECT OR FALSE INFORMATION SUPPLIED TO THE BOARD OR AS A RESULT OF AN ERROR. IN SUCH INSTANCE THE OPERATING LICENCE MUST BE RETURNED TO THE BOARD FOR CORRECTION.
- 9. THE VEHICLE MUST BE COVERED BY MOTOR VEHICLE INSURANCE AS WELL AS PERSONAL LIABILITY INSURANCE.



LGKZNG13-2022-JUN

REGION: ALL

1) Application Number: APP0141551

Applicant: SG KHUMALO ID NO. 9002275892088 3)

Association: GREYS & CHASEVALLEY TAXIS ASSOCIATION

Existing Licence Holder: BR KHUMALO 5)

ID NO. 6603031085082

Type of application: DECEASED TRANSFER AND NEW OPERATING 7)

Vehicle Type: MINIBUS TAXI

Region: UMGUNGUNDLOVU 11)

4)

Applicant Address: 2220 KWAPATA LOCATION KWAPATA PIETERMARITZBURG 3201

Existing Licence Holder Address: 8 STOTT RD PRESTBURY PIETERMARITZBURG 6)

Operating Licence Number: LGKZN0403001123 8)

Gazette Number: LGKZNG13-2022-JUN

10) 1 X 9-16 (SEATED) + 0 (STANDING)

12.1 2100GG2100GG00047282 - OAK PARK TO FREEDOM SQUARE

2)

OAK PARK FROM (ORIGIN): OAK PARK TERMINUS - TOWN BUSH/IRELAND (KPR0083). TO (DESTINATION): FREEDOM SQUARE TAXI TERMINUS NO.1-OFF LONGMARKET (KPC0007). FORWARD ROUTE: IRELAND, L.KENNETH, R.MATHEW BARON, R.IRELAND, L.TOWN BUSH, L.MCCARTHY (CASCADES SHOPPING CENTER), RETURN MCCARTHY, L.TOWN BUSH, BECOMES CHATTERTON, L.VICTORIA, R.RETIEF, R.PIETERMARITZ, L.BOSHOF, R.CHURCH, L.OLD MARKET. RETURN ROUTE: LONGMARKET, L.BOSHOF, BECOMES CHATTERTON, BECOMES TOWN BUSH, R.MCCARTHY (CASCADES SHOPPING CENTER), BEFLIRIN MCCARTHY B. TOWN BUSH RETURN MCCARTHY, R.TOWN BUSH.



LGKZNG13-2022-JUN

REGION: ALL

1) Application Number: APP0141559

Applicant: ☐ KWANGWANASE TAXI ASSOCIATION PRIMARY CO-OPERATIVE LIMITED

ID NO. 2015/010934/24

Association: KWANGWANASE TAXI ASSOCIATION

5) Existing Licence Holder: RF KHUMALO

ID NO. 5811255793080

2) Gazette Number: LGKZNG13-2022-JUN

4) Applicant Address: P O BOX 494 KWANGWANASE 3973

6) Existing Licence Holder Address: P.O. BOX 494

P.O. BOX 494 KWANGWANASE KWAZULU-NATAL

8) Operating Licence Number: LGKZN0603000791

10) 1 X 21 (SEATED) + 0 (STANDING)

7) Type of application: NORMAL TRANSFER

9) Vehicle Type: MINIBUS

11) Region: UMKHANYAKUDE

12.1 22079A21004R10052191 - KWANGWANASE TO DURBAN

FROM KWANGWANASE WE TAKE 12/5 WEST ROAD, STRAIGHT TO PHELINDABA CYCLE, TURN LEFT TO 12/2, PASS NGUTSHANE, PASS MSELENI, MBAZWANA, PASS LOWER MKUZE, MDUKU, PASS HLUHLUWE, STRAIGHT TO WEST ROAD, TURN LEFT TO 12/2, SOUTH PASS MFEKAYI, MTUBATUBA, PASS MBONAMBI, TO MANDENI AND ONLY DROP PASSENGERS, PASS STANGER TAXI RANK, EMPANGENI, MAHARINI, GINGINDLOVU, STANGER ROAD TO DURBAN, MHLANGA TO THE ROBOD NEAR CASINO, WE TAKE ARGUI STREET, WE PASS TRAIN BRIDGE, TURN LEFT 16/2, MNGENI ROAD, PASS DURBAN STATION TO THE YMCA TAXI AND RETURN USING THE SAME ROUTE.

12.2 22079A2207XJ10052192 - KWANGWANASE TO EMPANGENI

FROM KWANGWANASE WE TAKE R2/5 WEST ROAD, STRAIGHT TO EPHELINDABA CYCLE AND CONTINUE TO F622/5, PASS SKHEMELE AND CROSS PONGOLA RIVER, PASS MALWALWA BOOM GATE PASS BHAMBANANA AND TURN LEFT TO 622/1 TO JOZINI PASS NKOKONI, TURN LEFT TO 62 SOUTH, STRAIGHT N2, PASS MKUZE, PASS BABAYALAA HOTEL, PASS HLUHLUWE, PASS MTUBA, VIA MBONAMBI, PASS NSELENI STRAIGHT 18 Y-JUNCTION, TURN RIGHT TO R102, WE GO STRAIGHT TO THE SECOND ROBOT, TURN LEFT, TAKE RIGHT TO TANNER ROAD, TURN LEFT TO B-RANK AND RETURN TO SAME ROUTE.

12.3 22079A22077Z10052193 - KWANGWANASE TO MKUZE

FROM KWANGWANASE TAXI RANK WE TAKE F22/5 WEST ROAD, STRAIGHT TO PHELINDABA CYCLE, TAKE F522/5 WEST, PASS SCABAZINI, PASS SKHEMELELE, PASS MAKWAKWA, PASS BHAMBANANA, TURN INTO F22/51 PASS JOZINI, NKONKONI, TURN LEFT INTO N2 SOUTH, DRIVE 12KM, TURN LEFT INTO MKUZE TAXI RANK AND RETURN ON THE SAME ROUTE.

12.4 22079A22079A00052194 - KWANGWANASE TO INGWAVUMA

FROM KWANGWANASE TAXI RANK WE TAKE F2/5 WEST ROAD, PASS PHELINDABA CYCLE, WE TAKE F52/5 STRAIGHT TO SCABAZINI, PASS SKHEMELELE PASS MAKWAKWA, BHAMBANANA AND PROCEED STRAIGHT INGWAVUMA ROPAD, PASS NTABEYENGWE TO INGWAVUMA TAXI RANK AN RETURN TO THE SAME ROUTE.

12.5 22079A22079A00052195 - KWANGWANASE TO SKHEMELELE

FROM KWANGWANASE TAXI RANK WE TAKE F22/5 WEST ROAD, PASS ZANGOMENI, PASS NONDWAYIZA, PASS PHELINDABA CYCLE, PROCEED STRAIGHT TO R522/5, PASS SCABAZINI, PASS MTIKINI AND SKHEMELELE AND RETURN TO THE SAME ROUTE

12.6 22079A22079A00052196 - KWANGWANASE TO EPHONDWENI

FROM KWANGWANASE TAXI RANK WE TAKE F22/5 WEST ROAD, PASS PHELINDABA CYCLE, PROCEED STRAIGHT TO F522/5, PASS SCABAZINI, SHANGWANA, MTIKINI, SKHEMELELE, TURN TO D1894, PASS NDABA CLINIC, OPHONDWENI MARKET, DIRECT AND RETURN USING THE SAME ROUTE

12.7 22079A22079A00052197 - KWANGWANASE TO MBAZWANA

FROM KWANGWANASE TAXI RANK WE TAKE 122/5 WEST ROAD, VIA PHELINDABA CYCLE, RETURN LEFT TO 122/0, PASS NSALAMANGA HIGH SCHOOL VIA GENERAL OR EGAGASINI, NGUTSHANA PASS MLAMULA, MSELENI HOSPITAL, MBAZWANA TAXI RANK, DIRECT AND RETURN ON THE SAME ROUTE

12.8 22079A22079A00052198 - KWANGWANASE TO MANZENGWENYA

FROM KWANGWANASE TAXI RANK WE TAKE F22/5 WEST ROAD, PASS ZANGOMENI, KWA-NONDWAYIZA, PASS PHELINDABA CYCLE, TURN LEFT TO R22/0, PASS KOFI PRIMARY, VILANCE NSALAMANGA HIGH SCHOOL, PASS EGAGASINI, NGUTSHANA, LEFT TO D849 STRAIGHT TO D1849, PASS MAKATSINI, MAPHOYISENI, EMTHUZINI, PASS HLAHLAMBA STRAIGHT TO CHITHIMUZI AND MANZENGWENYA PRIMARY SCHOOL AND DIRECT AND RETURN USING THE SAME ROUTE

12.9 22079A22079A00052199 - KWANGWANASE TO EMFIHLWENI

FROM KWANGWANASE TAXI RANK WE TAKE F22/5 WEST ROAD, TURN RIGHT INTO D1881, PASS SHAYIANA HIGH SCHOOL, PASS ZAMALEKA TO MASINGA HOME STRAIGHT ROAD TO MFIHLWENI ROYAL AND RETURN TO THE SAME ROUTE

12.10 22079A22079A00052200 - KWANGWANASE TO KWAPHUZAMINI

FROM KWANGWANASE TAXI RANK WE TAKE F22/5 EASTERN / NORTH LALA LODGE, PASS STAR OF THE SEA HIGH SCHOOL NEAR BORDER RIGHT TO SOKA LEZANGOMA, TURN LEFT ROAD NO NUMBER TO KWAPHUZA BORDER, PASS NAZARETH CHURCH TEMPLE AND MTHWETHWA OLD SHOP, STRAIGHT KWAPHUZA MINI BORDER POST DIRECT AND RETURN ON THE SAME ROUTE

12.11 22079A1205GJ10052209 - KWANGWANASE TO JOHANNESBURG

FROM KWANGWANASE WE TAKE R22/5 WEST ROAD PASS PHELINDABA CYCLE, PROCEED STRAIGHT TO R522/5 PASS SKHEMELELE TO MAKWAKWA BOOM GATE STRAIGHT TO BHAMBANANA TO JOZINI DAM, PROCEED STRAIGHT TO NKONKONI AND RIGHT TO 12, NORTH PASS PHONGOLA PASS TSHEJUBA HOSPITAL, PASS ERMELO WE PROCEED TO R17 BETHAL PASS TRICHARD VIA KING ROSE LESLEY, PASS SPRINGS, PASS BENONI VIA GERMISTON WE TAKE COMMERCIAL STREET STRAIGHT, TURN TO WALMARUS STREET, TURN TO WANDERES STREET TO THE PARK CITY TAXI RANK NO.1 AND RETURN USING THE SAME ROUTE.



LGKZNG13-2022-JUN REGION: ALL

1)	Application Number: APP0141566	2)	Gazette Number: LGKZNG13-2022-JUN
-,	Applicant: TD MULONDO ID NO. 5311015575083 Association: OSIZWENI UTRECHT B.TAXI ASSOCIATION	4)	Applicant Address: PO BOX 11547 NEWCASTLE
	Existing Licence Holder: NOT APPLICABLE ID NO. NOT APPLICABLE	6)	2940 Existing Licence Holder Address: NOT APPLICABLE
7)	Type of application: NEW OPERATING LICENCE	8)	Operating Licence Number: LGKZN0103000395
-,	Vehicle Type: MINIBUS	10)	1 X 15 (SEATED) + 0 (STANDING)
,	Region: AMAJUBA	/ALLEN	OTDEET TAY DANK
12.1	2100F52100F500047405 - NEWCASTLE (TERMINUS STREET) TO NEWCASTLE FROM NEWCASTLE TAXI RANK, TERMINUS STREET, LEFT INTO KIRKLAND S' TUGELA STREET (INCANDU PARK), RIGHT INTO HJ VAN ECK STREET, LEFT I DRAKENSBERG STREET, LEFT INTO VICTORIA ROAD, RIGHT INTO ALLEN ST	TREET, I NTO AQ	LEFT INTO ALLEN STREET, RIGHT INTO DRAKENSBERG, LEFT INTO UAMARINE STREET, RIGHT AMETHYST STREET, RIGHT
12.2	2100F521005B10047394 - NEWCASTLE TO NONGOMA		
	FROM NEWCASTLE TAXI RANK, LEFT KIRKLAND, RIGHT ALLEN STREET, LEF NONGOMA TAXI RANK AND RETURN.	T Ni 1, RI	GHT MR483, RIGHT R34 LEFT R33 ONTO R69 RIGHT INTO R618 TO
12.3	2100F52100NE10047395 - NEWCASTLE TO EMPANGENI		
	FROM NEWCASTLE TAXI RANK TURN LEFT INTO KIRKLAND STREET, TURN F TURN RIGHT INTO R34, INTO THE TAXI RANK IN EMPANGENI AND RETURN.	RIGHT IN	TO ALLEN STREET, TURN LEFT INTO N1, TURN RIGHT INTO MR483,
12.4	2100F52100GN10047396 - NEWCASTLE TO NQUTHU		
	FROM NEWCASTLE TAXI RANK LEFT KIRKLAND RIGHT ALLEN STREET LEFT AND RETURN.	N11 RIGI	HT MR483 RIGHT R34 ONTO NKANDE ROAD TO NQUTHU TAXI RANK
12.5	2100F52100M110047397 - NEWCASTLE TO DUMBE		
	FROM NEWCASTLE TAXI RANK, LEFT KIRKLAND RIGHT ALLEN LEFT N11 LEFT MR483 RIGHT R34 LEFT R33 RIGHT DUMBE TAXI RANK IN PAULPIETERSBURG AND RETURN.		
12.6	2100F521004R10047398 - NEWCASTLE TO VRYHEID		
	FROM NEWCASTLE TAXI RANK, LEFT INTO KIRKLAND RIGHT ALLEN STREET LEFT MR483 RIGHT R34 LEFT R33 LEFT TO R33 VRYHEID TAXI RANK AND RETURN.		
12.7	2100F521003Q10047401 - NEWCASTLE TO DUNDEE		
	FROM NEWCASTLE TAXI RANK, LEFT KIRKLAND RIGHT ALLEN STREET RIGH		
12.8	2100F62100F500047417 - GROOTGELUK SCHOOL TO NEWCASTLE (TERMINUS STREET TAXI RANK) FROM GROOTGELUK SCHOOL, TURN LEFT ONTO P209 ROAD, ONTO P296 STREET; TURN LEFT INTO MP483, LEFT INTO N11 ROAD, RIGHT INTO ALLEN		
	STREET, LEFT INTO KIRKLAND STREET, RIGHT INTO VOORTREKKER STREE		
12.9	2100F62100F500047406 - MANZANA SCHOOL TO NEWCASTLE (TERMINUS ST	REET TA	AXI RANK)
	FROM MANZANA SCHOOL ONTO OSIZ5, LEFT INTO MA483, RIGHT INTO ALBERT WESSELS STREET, RIGHT INTO ALLEN STREET, LEFT INTO KIRKLAND STREET, RIGHT INTO VOORTREKKER STREET TO TERMINUS STREET TAXI RANK NEWCASTLE AND RETURN.		
12.10	2100F62100F500047407 - KOBANE SCHOOL TO NEWCASTLE (TERMINUS STREET TAXI RANK)		
	FROM KABANE SCHOOL, BLAAUBOSCH ONTO P209, LEFT INTO P296, LEFT MR483, LEFT INTO N11, RIGHT INTO ALLEN STREET, LEFT INTO KIRKLAND, RIGHT INTO VOORTREKKER STREET TO TERMINUS STREET TAXI RANK NEWCASTLE AND RETURN.		
12.11	2202BS2100F600047408 - OSIZWENI TAXI RANK TO UTRECHT TAXI RANK		
12.12	FROM OSIZWENI TAXI RANK, RIGHT INTO MR483, LEFT R34, RIGHT TO UTRECHT TAXI RANK AND RETURN.		
12.12	2100F62100F500047410 - DLANGALALA SHOPPING CENTRE TO NEWCASTLE (TERMINUS STREET TAXI RANK) FROM DLANGALALA SHOPPING CENTRE, INVERNESS FARM, ONTO OSIZ9 STREET, TURN LEFT INTO OD38 STREET, TURN LEFT INTO OSIZ9 STREET, TURN LEFT INTO OSIZ9 STREET, TURN LEFT INTO MP483, RIGHT INTO ALBERT WESSELS STREET, TURN RIGHT INTO HARDWICK STREET, LEFT INTO HARDWICK STREET, RIGHT INTO ALLEN STREET, LEFT INTO KIRKLAND STREET, RIGHT INTO VOORTREKKER STREET TERMINUS STREET TAXI RANK NEWCASTLE AND RETURN.		
12.13	2100F62100F500047411 - MEMEZANI STORE TO NEWCASTLE (TERMINUS STF	REET TA	XI RANK)
	FROM MEMEZANI STORE, JOHNSTONE FARM, TURN RIGHT INTO MP483, TUR STREET, LEFT INTO HARDING STREET, RIGHT INTO ALLEN STREET, LEFT IN TERMINUS STREET TAXI RANK NEWCASTLE AND RETURN.	RN RIGH TO KIRK	T INTO ALBERT WESSELS STREET, RIGHT INTO HARDWICK (LAND STREET, RIGHT INTO VOORTREKKER STREET, RIGHT INTO
12.14	2100F62100F500047412 - JAKALASPAN TO NEWCASTLE (TERMINUS STREET	TAXI RA	NK)
	FROM JAKALASPAN, ENYONINI CHURCH ALONG MF483, LEFT INTO N11 ROA VOORTREKKER STREET, RIGHT INTO TERMINUS STREET TAXI RANK NEWC,		
12.15	2202BS2100F500047413 - OSIZWENI POST OFFICE TO NEWCASTLE (TERMINI		
	FROM OSIZWENI POST OFFICE ALONG OSIZ3 STREET, TURN LEFT INTO OB7 STREET, TURN RIGHT INTO OB2 STREET, TURN LEFT INTO OSIZ1 STREET, TURN LEFT INTO M11, TURN RIGHT INTO ALLEN STREET, LEFT INTO KIRKLAND STREET, RIGHT INTO VOORTREKKER STREET TO TERMINUS STREET TAXI RANK NEWCASTLE AND RETURN.		



LGKZNG13-2022-JUN REGION: ALL

12.16	2100F62100F500047414 - DICKS FARM (MR483) TO NEWCASTLE (TERMINUS STREET TAXI RANK)			
	FROM DICKS FARM IN OSIZWENI ALONG MR483, TURN RIGHT INTO ALBERT WESSELS STREET, TURN RIGHT INTO HARDWICK STREET, TURN LEFT INTO HARDING STREET, RIGHT INTO ALLEN STREET, LEFT INTO KIRKLAND STREET, RIGHT INTO VOORTREKKER STREET, RIGHT INTO TERMINUS STREET TAXI RANK NEWCASTLE AND RETURN			
12.17	2100F62100F500047415 - UMNDOZO VILLAGE (MR483) TO NEWCASTLE (TERMINUS STREET TAXI RANK)			
	FROM UMNDOZO VILLAGE MR483, TURN LEFT INTO N11 ROAD RIGHT INTO ALLEN STREET, LEFT INTO KIRKLAND STREET, RIGHT INTO VOORTREKKEF STREET, RIGHT INTO TERMINUS STREET TAXI RANK NEWCASTLE AND RETURN.			
12.18	2202BS2100F600047418 - OSIZWENI TOP RANK P209 TO KWA-MDAKANE TAXI RANK			
	FROM OSIZWENI TOP RANK P209 ROAD TO KWA-MDAKANE TAXI RANK AND RETURN.			
12.19	2100F57100LX10047419 - OSIZWENI TO MADADENI			
	FROM OSIZWENI TOWNSHIP ALL UNITS TO MADADENI TOWNSHIP ALL SECTIONS AND RETURN.			
12.20	2202BS2100F500047420 - OSIZWENI TOP RANK P209 TO NEWCASTLE (TERMINUS STREET TAXI RANK)			
	FROM OSIZWENI TOP RANK P209, ONTO P296 STREET, TURN LEFT INTO MP483, LEFT INTO N11 ROAD, RIGHT INTO ALLEN STREET, INTO KIRKLAND STREET, RIGHT INTO VOORTREKKER STREET, RIGHT TO TERMINUS STREET TAXI RANK NEWCASTLE AND RETURN.			
12.21	2202BS2100F500047421 - OSIZWENI HIGH SCHOOL OE27 TO NEWCASTLE (TERMINUS STREET TAXI RANK)			
	FROM OSIZWENI HIGH SCHOOL OE27 STREET, TURN RIGHT INTO P209 ROAD, ONTO P296, TURN LEFT INTO MR483, TURN RIGHT INTO ALBERT WESSELS STREET, TURN RIGHT INTO HARDWICK STREET, LEFT INTO MURCHISON STREET, RIGHT INTO VOORTREKKER STREET TO TERMINUS STREET TAXI RANK NEWCASTLE AND RETURN.			
12.22	2202BS2100F500047422 - OSIZWENI HIGH SCHOOL OE27 TO NEWCASTLE (TERMINUS STREET TAXI RANK)			
	FROM OSIZWENI HIGH SCHOOL OE27 STREET, TURN RIGHT OE1 STREET, LEFT OSIZ5 STREET, TURN RIGHT INTO P209 ROAD, ONTO P296 STREET, TURN LEFT INTO MR483, RIGHT INTO ALBERT WESSELS STREET, TURN RIGHT INTO ALLEN STREET, LEFT INTO KIRKLAND STREET, RIGHT INTO VOORTREKKER STREET, RIGHT TO TERMINUS STREET TAXI RANK NEWCASTLE AND RETURN.			
12.23	2202BS2202BQ00047423 - BOB SHOPPING CENTRE OSIZ8 TO NEWCASTLE (TERMINUS STREET TAXI RANK)			
	FROM BOB SHOPPING CENTRE OSIZ8 STREET, TURN RIGHT OD17 STREET, TURN LEFT OSIZ9 STREET, LEFT INTO OD38 STREET, RIGHT INTO OSIZ8 STREET, LEFT OSIZ7 STREET, TURN RIGHT OSIZ5 STREET, TURN LEFT INTO MP483, LEFT INTO N11 ROAD, TURN RIGHT INTO ALLEN STREET, KIRKLAND STREET, RIGHT INTO VOORTREKKER STREET, TURN RIGHT TO TERMINUS STREET TAXI RANK NEWCASTLE AND RETURN.			
12.24	2100F62100F500047424 - MAKHANYA TAXI RANK OA75 TO NEWCASTLE (TERMINUS STREET)			
	FROM MAKHANYA TAXI RANK IN OSIZWENI ALONG O#5, TURN RIGHT INTO OSIZ3 STREET, TURN LEFT OSIZ1, TURN LEFT INTO MR483, TURN RIGHT INTO ALBERT WESSELS STREET, TURN RIGHT INTO HARDWICK STREET, LEFT INTO HARDING STREET, RIGHT INTO ALLEN STREET, LEFT INTO KIRKLAND STREET, RIGHT INTO VOORTREKKER STREET TO TERMINUS STREET TAXI RANK NEWCASTLE AND RETURN.			
12.25	2202BS2100F500047416 - OSIZWENI TAXI RANK OB1 TO NEWCASTLE (TERMINUS STREET TAXI RANK)			
	FROM OSIZWENI TAXI RANK OBI STREET, TURN LEFT INTO MR483, RIGHT INTO ALBERT WESSELS STREET, RIGHT INTO HARDWICK, LEFT INTO HARDING STREET, RIGHT INTO ALLEN STREET, LEFT INTO KIRKLAND STREET, RIGHT INTO VOORTREKKER STREET, RIGHT INTO TERMINUS STREET TAXI RANK NEWCASTLE AND RETURN.			
12.26	2100F62100F500047452 - MAKHANYA TAXI RANK TO NEWCASTLE (TERMINUS STREET TAXI RANK)			
	FROM MAKHANYA TAXI RANK IN OSIZWENI ALONG OÆ5 STREET, TURN RIGHT INTO OÆ3 STREET, TURN RIGHT INTO OA1 STREET, TURN LEFT OSIZS STREET, TURN RIGHT INTO OB7 STREET, TURN RIGHT INTO OB7 STREET, TURN RIGHT INTO OB7 STREET, TURN RIGHT INTO ALBERT WESSELS STREET, TURN LEFT INTO HARDWICK STREET, TURN LEFT INTO HARDING STREET, RIGHT INTO ALLEN STREET, LEFT INTO KIRKLAND STREET, RIGHT INTO VOORTHEKKER STREET TO TERMINUS STREET TAXI RANK NEWCASTLE AND RETURN.			
12.27	2100F62100F500047385 - RAMLAAN STORE TO NEWCASTLE (TERMINUS STREET TAXI RANK)			
	FROM RAMLAAN STORE, MAFAHLAWANA VILLAGE ALONG P209 ROAD, ONTO P296 STREET, TURN LEFT INTO MP483, TURN RIGHT INTO ALBERT WESSELS STREET, RIGHT INTO HARDWICK STREET, LEFT INTO HARDWICK STREET, RIGHT INTO ALLEN STREET, LEFT INTO KIRKLAND STREET, RIGHT INTO VOORTREKKER STREET TO TERMINUS STREET TAXI RANK NEWCASTLE AND RETURN			
12.28	2100F62100F500047386 - BOB SHOPPING CENTRE TO NEWCASTLE (TERMINUS STREET TAXI RANK)			
	FROM BOB SHOPPING CENTRE IN OSIZWENI ALONG OSIZ8 STREET, INTO OSIZ10 STREET, TURN LEFT OSIZ9 STREET, ONTO OSIZ7 STREET, TURN RIGHT OSIZ5 STREET, TURN LEFT INTO MP483, TURN RIGHT INTO N11 STREET, TURN LEFT INTO ALBERT WESSELS STREET, RIGHT INTO ALLEN STREET, LEFT INTO KIRKLAND STREET, RIGHT INTO VOORTREKKER STREET, RIGHT INTO TERMINUS STREET TAXI RANK NEWCASTLE AND RETURN			
12.29	2100F62100F500047387 - GOODHOPE SUPERMARKET TO NEWCASTLE (TERMINUS STREET TAXI RANK)			
	FROM GOOD HOPE SUPERMARKET, BLAAUBOSCH BRS, TURN INTO BRI, TURN RIGHT INTO MR483, RIGHT INTO ALBERT WESSELS, TURN RIGHT INTO HARDWICK STREET, LEFT INTO HARDING STREET, INTO ALLEN STREET, INTO KIRKLAND, RIGHT INTO VOORTREKKER STREET, RIGHT TO TERMINUS STREET TAXI RANK NEWCASTLE AND RETURN			
12.30	2100F62100F500047388 - BOB SHOPPING CENTRE TO NEWCASTLE (TERMINUS STREET TAXI RANK)			
	FROM BOB SHOPPING CENTRE IN OSIZWENI OSIZ 8 STREET, TURN LEFT OCI STREET, TURN RIGHT OSIZ5 STREET, TURN LEFT INTO MP483, LEFT INTO N11 ROAD, TURN RIGHT INTO ALLEN STREET, TURN LEFT INTO KIRKLAND STREET, RIGHT INTO VOORTREKKER STREET, RIGHT INTO TERMINUS STREET TAXI RANK NEWCASTLE AND RETURN.			
12.31	2100F62100F500047389 - KHIZANI TAXI RANK TO NEWCASTLE (TERMINUS STREET TAXI RANK)			
	FROM KHIZANI TAXI RANK IN OSIZWENI OSIZ5 STREET, TURN RIGHT INTO A 0'5 STREET, TURN RIGHT INTO OSIZ3 STREET, TURN LEFT OSIZ1 STREET, TURN LEFT INTO MF483, TURN RIGHT INTO ALBERT WESSELS STREET, TURN RIGHT INTO HARDWICK STREET, LEFT INTO HARDING STREET, RIGHT INTO ALLEN STREET, TURN LEFT INTO KIRKLAND STREET, INTO VOORTREKKER STREET, RIGHT TO TERMINUS STREET TAXI RANK NEWCASTLI AND RETURN.			
12.32	2100F521004P10047400 - NEWCASTLE TO PIETERMARITZBURG			
	FROM NEWCASTLE TAXI RANK, LEFT KIRKLAND, RIGHT ALLEN STREET, RIGHT N1, LEFT INTO N3 RIGHT INTO CHURCH STREET TO PIETERMARITZBURG TAXI RANK AND RETURN.			



LGKZNG13-2022-JUN

REGION: ALL

Application Number: APP0141577 1)

> Applicant: N MLOTSHWA ID NO. 9012205101088 Association: NOT AVAILABLE

Existing Licence Holder: NOT APPLICABLE ID NO. NOT APPLICABLE 5)

Type of application: NEW OPERATING LICENCE 7)

Vehicle Type: OTHER

3)

Region: ETHEKWENI AND ILEMBE 11)

Gazette Number: LGKZNG13-2022-JUN 2)

Applicant Address: 4) P O BOX 468 CATO RIDGE 3680

Existing Licence Holder Address: NOT APPLICABLE 6)

Operating Licence Number: NOTAVAILABLE 8)

1 X 15 (SEATED) + 0 (STANDING) 10)

KZPRERC2870922 - SCHOLARS AND THEIR PERSONAL EFFECTS:

NO.1224 HARARE TWO AREA TO NOMASWAZI HIGH SCHOOL
THE VEHICLE STARTS AT HOUSE NO.1224 HARARE TWO AREA, WHERE TWO CHILDREN EMBARK THE VEHICLE THEN TURNS LEFT PASSING
FREDVILLE PRIMARY SCHOOL, THE VEHICLE CONTINUES TO TURN LEFT ON LAYBY ROAD AND PICK UP TWO LEARNERS AT HOUSE NO.3293 NEXT TO
EBHODENI SHOP, THE VEHICLE CONTINUE STRAIGHT ON LAYBY ROAD PICKING UP ANOTHER TWO CHILDREN AT HOUSE NO.32974 KWA DLAMINI
RESIDENCE NEXT TO KWA DLAMINI SHOPPING COMPLEX, THE VEHICLE CONTINUES STRAIGHT PASSING BUFFALO CAR WASH THEN PICKING UP
FOUR LEARNERS AT HOUSE NO.325471 NEXT TO KWA MCHUNU BUS STOP THEN CONTINUES TO TAKE A RIGHT TURN AT (1803) OLD MAIN ROAD THEN
PICK UP 3 LEARNERS AT HOUSE NO.32548 KWA CHONCO RESIDENCE OPPOSITE ETHEMBENI SPECIAL NEEDS SCHOOL THEN CONTINUES ON (18103)
OLD MAIN ROAD AND TAKE A RIGHT TURN AT INCHANGA PARK COUNTRY VILLAGE INTERSECTION STILL ON THE (1803) OLD MAIN ROAD THE VEHICLE
CONTINUES STRAIGHT TOWARDS CATO RIDGE, PASSING CATO RIDGE TAKE A RIGHT TURN ONTO THE 18 FREEWAY TOWARDS PIETERMARITZBURG,
AFTER PASSING MKHONDENI, MARKET ROAD THE MINIBUS TAKES A LEFT ONTO ALEXANDRA NAD COMMERCIAL STREIGT PASSING THE UNIVERSITY
OF KWAZULU NATAL THEN PASSING THE SCOTTSVILLE MALL AND CONTINUES TO THE ALEXANDRA AND COMMERCIAL STREIGT PASSING THE UNIVERSITY
OF KWAZULU NATAL THEN PASSING THE SCOTTSVILLE MALL AND CONTINUES TO THE ALEXANDRA AND COMMERCIAL STREIGT ROBOTS, THE VEHICL
TURNS LEFT ONTO ALEXANDRA ROAD AND MAKES A DROP AT ALEXANDRA HIGH SCHOOL, THEREAFTER CONTINUE ON ALEXANDRA PASSING THE
ALEXANDRA POLICE STATION THEREAFTER BUS TURNS RIGHT TINTO PRINCESS MARGRET DRIVE CONTINUE ON ALEXANDRA PASSING THE
ALEXANDRA POLICE STATION THEREAFTER BUS TURNS RIGHT TUTN OF PRINCESS MARGRET DRIVE CONTINUE ON ALEXANDRA PASSING THE
BUST TURNS RIGHT THAT OF PRINCESS MARGRET DRIVE CONTINUE ON ALEXANDRA PASSING THE
BUST THE HARRY GWALA
STADIUM TOWARDS THE MARITZBURG BOWLING CLUB, AT THE ROUNDABOUT THE MINBUS TAKES A LEFT-TURN AND AT THE INTERSECTION OF PAR
DRIVE AND



LGKZNG13-2022-JUN

REGION: ALL

Application Number: APP0141578 1)

Applicant: RD NTOMBELA 3) ID NO. 5901235756081

Association: MANDINI-SUNDUMBILI AND TUGELA TAXI O.A

Existing Licence Holder: BM TSHOBENI 5)

ID NO. 7810107150083

Type of application: NORMAL TRANSFER

Vehicle Type: MINIBUS 9)

11) Region: ILEMBE

Gazette Number: LGKZNG13-2022-JUN 2)

Applicant Address: 4) A 94 KHULULEKA RD BHIDLA SECTION SUNDUMBILI 4491

Existing Licence Holder Address: 6)

SUNDUMBILI

Operating Licence Number: LGKZN0903000131 8)

1 X 15 (SEATED) + 0 (STANDING) 10)

12.1 2206WA2206W900047517 - MANDINI TAXI BANK TO NONGOMA

FROM MANDINI TAXI RANK USE THE OUTWARDS ROUTES AS STATED IN ROUTE2 ABOVE THEN ALONG R66 BECOMING KING DINIZULU HIGHWAY IN ULUNDI WHICH CHANGES BACK TO R66 AFTER PASSING ULUNDI, THEN IN NONGOMA STILL ALONG THE SAME ROUTE TURN LEFT INTO NONGOMA TAXI RANK.

FROM NONGOMA TAXI RANK TURN RIGHT INTO P66 THEN PROCEED STRAIGHT TO THE STARTING POINT USING THE SAME FORWARD ROUTE.

12.2 2206WA2202H110047518 - MANDINI TO EMPANGENI

FROM MANDINI TAXI RANK EITHER DRIVE ALONG ROAD NO.9459 THEN JOIN ROAD NO.258 TOWARDS R102 NORTHWARDS OR DRIVE ALONG ROAD NO.9459 BECOMING WHITE STREET AT ISITHEBE AND PROCEED ALONG AS DETAILED ABOVE IN ROUTEZ TOWARDS R102,AT EMPANGENI R102 BECOMES GRANTHAM HIGHWAY THEN TURN RIGHT TOWARDS FOURTH AVENUE CIRCLE THEN LEFT AND DRIVE ALONG TANNER ROAD THEN RIGHT INTO A DRIVE-WAY WHICH LEADS TO EMPANGENI TAXI RANK A AND FINALLY LEFT INTO A LONG DISTANCE TAXI RANK.

REVERSE ROUTE.

FROM EMPANGENI TAXI RANK JOIN TANNER ROAD THEN TURN LEFT AND DRIVE INTO FOURTH AVENUE CIRCLE AND PROCEED ALONG 1802, USE THE SAME FORWARD ROUTE TO DRIVE BACK TO THE STARTING POINT.

2206WA1205GJ10047523 - MANDINI TO STANGER 12.3

FROM MANDINI TAXI RANK MAKE USE OF OUTWARD ROUTES AS DETAILED IN ROUTE1 ABOVE THEN AT AN INTERSECTION OF RIO2 AND BLYTHEDALE BEACH IN STANGER TURN RIGHT INTO LINK STREET AND RIGHT AGAIN JOINING BALCOMB STREET THEN LEFT INTO STANGER TAXI RANK. RETURN USING THE SAME ROUTE

12.4 2206WA2206LS10047529 - MANDINI TAXI RANK TO DURBAN TAXI RANK

2206WA2206LS10047529 - MANDINI TAXI RANK TO DURBAN TAXI RANK
FROM MANDINI TAXI RANK PROCEED ALONG AN OUTWARD ROAD FROM THE RANK THEN TURN RIGHT INTO ROAD NO.R59, DRIVE ALONG THEN
TURN LEFT INTO ROAD NO.258 THEN PROCEED ONTO AN ON RAMP TO RIO2, TURN LEFT SOUTHWARDS ALONG RIO2 AT STANGER TURN LEFT INTO
BLYTHEDALE BEACH DRIVE ALONG R74 AND THEN JOIN INTO N2 FREEWAY, PROCEED ALONG N2 FREEWAY AND TURN LEFT AT UMHLANGA INTO M1
LEFT INTO M4, THEN PROCEED TOWARDS THE CITY CENTRE ALONG M4 AND TURN RIGHT INTO M17W ARGYLE ROAD THEN LEFT INTO RIO2 UMGENI
ROAD. PROCEED ALONG AND TURN RIGHT INTO LEOPOLD STREET THEN LEFT MARKET ROAD AND THEN JOIN WILLIAMS ROAD. TURN RIGHT INTO
SMITH STREET THEN RIGHT INTO WARWICK AVENUE. RIGHT INTO ALICE STREET AND THEN LEFT INTO ALBERT STREET AND PARK ON THE RIGHT
INTO THE TEACHER'S CENTRE TAXI RANK.

ALTERNATIVE BOLITE

ALLENIATIVE AUDIE
FROM MANDINI TAXI RANK PROCEED AS STATED ABOVE IN ROUTE1.ALONG ROAD NO.258 TURN RIGHT INTO N2 FREEWAY DRIVE ALONG AND AT E.B.
CLOETE JUNCTION TURN LEFT INTO N3 TOWARDS EAST THEN JOIN OLD DUTCH ROAD BECOMING ALICE STREET THEN RIGHT INTO MARKET ROAD
PROCEED ALONG AND DROP OFF PASSENGERS AT BEREA STATION THEN PROCEED ALONG WILLIAMS ROAD AND TURN RIGHT INTO SMIT STREET
AND PROCEED AS STATED ABOVE TO THE FINAL DESTINATION.

RETURN ROUTE

HELUMN HOUTE
FROM TEACHER'S CENTRE TAXI RANK EITHER RIGHT INTO UMGENI ROAD TURN RIGHT INTO LEOPOLD STREET AND JOIN CANONGATE ROAD THEN
PROCEED STRAIGHT INTO N3 FREEWAY AND DRIVE BACKWARDS USING THE SAME FORWARD ROUTE AS STATED ABOVE OR DRIVE ALONG UMGENI
ROAD THEN PROCEED AS STATED IN THE FORWARD ROUTE ABOVE.

12.5 2206WA2100DX10047487 - MANDINI TAXI BANK TO MELMOTH TAXI BANK

FROM MADDINI TAXI RANK USE THE OUTWARD ROUTES AS STATED IN ROUTE2 ABOVE THEN ALONG R66/ R34 MELMOTH BECOMING PIET RETIEF STREET TURN RIGHT INTO VICTORIA STREET AND THEN TURN LEFT INTO MELMOTH TAXI RANK.

FROM MELMOTH TAXI RANK TURN RIGHT INTO VICTORIA STREET AND LEFT INTO PIET RETIEF STREET BECOMING R66 PROCEED ALONG BACKWARDS TO THE STARTING POINT USING THE SAME FORWARD ROUTE.

12.6

2206WA22076I10047489 - MANDINI TAXI RANK TO ULUNDI TAXI RANK FROM MANDINI TAXI RANK USE THE OUTWARD ROUTES AS STATED IN ROUTE2 ABOVE THEN ALONG R66/ R34 BECOMING R66 WHICH CHANGES INTO KING DINIZULU HIGHWAY IN ULUNDI TURN RIGHT INTO PRINCESS MAGOGO STREET THEN LEFT INTO ULUNDI TAXI RANK.

REVERSE ROUTE.
FROM ULUNDI TAXI RANK TURN RIGHT INTO PRINCESS MAGOGO STREET THEN LEFT INTO KING DINIZULU HIGHWAY BECOMING R66 THEN DRIVE BACKWARDS ALONG THE SAME FORWARD ROUTE



GAZETTE LGKZNG13-2022-JUN

REGION: ALL

12.7 2206WA22071T10047514 - MANDINI TO ESHOWE

FROM MANDINI TAXI RANK TURN LEFT INTO ROAD NO.P459 BECOMING WHITE STREET AT ISITHEBE WHICH ALSO CHANGES INTO ROAD NO.P265, PROCEED ALONG AND TURN LEFT AND JOIN RIOZ TURN LEFT AND PROCEED ALONG R66, TURN LEFT INTO ROAD NO.P323 BECOMING JOHN ROSS HIGHWAY THEN RIGHT INTO OSBORNE ROAD AND INTO A ROAD WHICH LEADS TO ESHOWE TAXI RANK.

FROM MANDINI TAXI RANK TURN RIGHT INTO ROAD NO.459 TURN LEFT INTO ROAD NO. 258 PROCEED STRAIGHT AND TURN LEFT INTO R102 THEN DRIVE ALONG AS STATED ABOVE TO THE FINAL DESTINATION.

ALTERNATIVELY:

DRIVE ALONG ROAD NO.258 AND TURN LEFT INTO N2 FREE WAY THEN LEFT INTO P66 ESHOWE DIRECTION AND PROCEED ALONG R66 THEN LEFT TURN INTO KANGELA ROAD AND LEFT TURN IN TO MANGOSUTHU BUTHELEZI DRIVE AND LEFT INTO OSBORNE ROAD THEN RIGHT INTO A ROAD WHICH LEADS TO ESHOWE TAXI RANK.

REVERSE ROUTE: FROM ESHOWE TAXI RANK TURN LEFT INTO MAIN ROAD THEN RIGHT INTO JOHN ROSS HIGHWAY BECOMING ROAD NO.7823 AND THEN DRIVE BACKWARDS USING THE SAME FORWARD ROUTE OR FROM JOHN ROSS HIGHWAY PROCEED INTO OSBORNE ROAD, THEN RIGHT INTO MANGOSUTHU BUTHELEZI DRIVE AND RIGHT INTO KANGELA ROAD THEN RIGHT INTO 1766 AND DRIVE BACKWARDS USING THE SAME FORWARD

2206WA2206W900047516 - MANDINI TAXI RANK TO MTUBATUBA TAXI RANK FROM MANDINI TAXI RANK USE THE OUTWARD ROUTES MENTIONED IN ROUTE 2 ABOVE THEN ALONG ROAD NO. 258 TURN LEFT AND PROCEED ALONG N2 FREE WAY. DRIVE ALONG N2 AND AFTER PASSING KWAMSANE TOWNSHIP TURN RIGHT INTO ROAD NO. 2237/ R618 PROCEED ALONG THEN TURN LEFT INTO RIVERVIEW ROAD AND THEN RIGHT INTO INYATHI ROAD RIGHT AGAIN INTO INKOSI. MTUBATUBA ROAD THEN PROCEED STRAIGHT

RETURN ROUTE

FROM MTUBATUBA TAXI RANK DRIVE ALONG INKOSI MTUBATUBA ROAD THE TURN LEFT INTO INYATHI ROAD AND THEN DRIVE BACKWARDS USING THE SAME FORWARD ROUTE

2206WA2209QT00047515 - UNIVERSITY PARK TO REKENS/ISITHEBE, SUNDUMBILI TO ISITHEBE INDUSTRIAL AREA 12.9

FROM MANDINI TAXI RANK DRIVE ALONG AS DETAILED IN ROUTE2 ABOVE THEN AT ISITHEDE TURN LEFT INTO BLUE STREET THEN GO ALONG GREEN STREET THEN DRIVE ALONG ALL THE MAIN STREETS SUCH AS YELLOW STREET , BROWN STREET, ORANGE STREET AND RED STREET.

RETURN ROUTE
FROM AGREED UPON PICK-UP POINTS IN ISITHEBE INDUSTRIAL AREA DRIVE ALONG ALL MAIN STREETS BACK TO THE STARTING POINT USING THE SAME FORWARD ROUTE

12.10

2206WA2207XJ10047520 - MANDINI TAXI RANK TO EMPANGENI TAXI RANK FROM MANDINI TAXI RANK TO EMPANGENI TAXI RANK, TURN RIGHT FROM MANDINI ROBOT, TURN LEFT INTO R02 (N2), TURN RIGHT USING TANNER ROAD TO EMPANGENI TAXI RANK DROP OFF AND PICK UP AT THE RANK, BACK TO MANDINI USING THE SAME ROUTE

12.11 2206WA22074410047527 - MANDINI TAXI BANK TO MKUZE TAXI BANK

FROM MANDINI TAXI RANK MAKE USE OF OUTWARDS ROUTES AS DETAILED IN ROUTES8 & 9 ABOVE, THEN ALONG R102 PROCEED ALONG AS STATED IN ROUTE 14 ABOVE AND ARRIVE AT MKUZE TAXI RANK.



LGKZNG13-2022-JUN

REGION: ALL

1) Application Number: APP0141579

3)

Applicant: SG LUSHABA ID NO. 7509200342080 Association: KLIPRIVER TAXI ASSOCIATION

Existing Licence Holder: NOT APPLICABLE **ID NO.** NOT APPLICABLE 5)

Type of application: NEW OPERATING LICENCE 7)

Vehicle Type: MINIBUS 9)

11) Region: UTHUKELA

Gazette Number: LGKZNG13-2022-JUN 2)

Applicant Address: 4) PO BOX 1960 LADYSMITH 3370

Existing Licence Holder Address: NOT APPLICABLE 6)

Operating Licence Number: LGKZN0303000758 8)

1 X 13 (SEATED) + 0 (STANDING) 10)

2202DH2202DH00051140 - FROM KLIPRIVER TAXI RANK TO POINTS WITHIN THE PROVINCE OF KWAZULU-NATAL ONLY. NO PICKING UP OR SETTING DOWN OF PASSENGERS EN ROUTE. 12.1

2202DK2100BF00051105 - BURFORD TO LADYSMITH/EMNAMBITHI
FROM APPROVED TAXI RANK AT BURFORD - ESIDAKENI, TURN LEFT OR RIGHT INTO:287 AND PROCEED ALONG D287 INTO SGODIPHOLA, LOAD AND
OFFLOAD ALONG D287 AND TURN RIGHT INTO DRIEFONTEIN ROAD AND TURN RIGHT INTO NEWCASTLE ROAD N11.TURN LEFT INTO THOMPSON ROAD
AND PROCEED WITH THOMPSON ROAD INTO ILLING ROAD, OFFLOAD, TURN RIGHT INTO ALFRED STREET ALONG SALLFRED STREET AND TURN LEFT
INTO MURCHISON STREET ALONG MURCHINSON OFFLOAD AND TURN LEFT INTO KING STREET AND TURN LEFT INTO LYELL STREET AND TURN RIGHT
INTO MURCHISON STREET ALONG MURCHINSON OFFLOAD AND TURN LEFT INTO KING STREET AND TURN LEFT INTO LYELL STREET AND TURN RIGHT

INTO MURCHISON STREET ALONG MURCHINSON OFFLOAD AND TURN LEFT INTO KING STREET AND TURN LEFT INTO LYELL STREET AND TURN RIGHT 12.2 INTO LYELL STREET TAXI RANK AND RETURN TO ILLING ROAD.

ALTERNATIVE:

RECLIBATIVE.

FROM ALFRED STREET TURN LEFT INTO CRAWSHAW ROAD INTO CRAWSHAW ROAD INTO LYELL STREET ALONG LYELL STREET TURN LEFT INTO LYELL STREET TAXI RANK, AND RETURN TO ILLING ROAD TAXI RANK.



LGKZNG13-2022-JUN

4	Transport Province of KwaZulu-Natal		REGION: ALL	
1)	Application Number: APP0141582	2)	Gazette Number: LGKZNG13-2022-JUN	
3)	Applicant: TO MAJIYA ID NO. 4712070160086 Association: M.N.R (UMLAZI WEST) TAXI ASSOCIATION	4)	Applicant Address: NO 1 PENGUIN PLACE W473 UMLAZI 4066	
5)	Existing Licence Holder: MI MAJIYA ID NO. 7611255269083	6)	Existing Licence Holder Address: NO 1 PENGUIN PLACE W473 UMLAZI DURBAN KWA-ZULU NATAL 4031	
7)	Type of application: DECEASED TRANSFER	8)	Operating Licence Number: LGKZN1203001178	
9)	Vehicle Type: MINIBUS	10)	1 X 14 (SEATED) + 0 (STANDING)	
11)	Region: NINGIZMU 2			
12.1	2202IR2202IR00049126 - FROM THE CORNER OF NGQWELE ROAD AND UNO.1103, LEFT INTO ROAD NO.1204 AND PROCEED TO EZINDONGENI.	JKHOZI ROAI	D (UMLAZI STATION), ALONG NGQWELE ROAD, INTO ROAD	
12.2	2202IR2202IR00049128 - FROM CORNER OF NGQWELE ROAD AND UKHC MANGOSUTHU HIGHWAY, RIGHT INTO ROAD NO.1204, LEFT INTO ROAD MANGOSUTHU HIGHWAY AND PROCEED TO EZINDONGENI.	NO.1203, IN	TO ROAD NO.1403, LEFT INTOPHILA NDWANDWE ROAD, LEFT INTO	
12.3	2202IR2202IR00049129 - FROM THE CORNER OF NGOWELE ROAD AND U NO.1103, RIGHT INTO MABHUDU ROAD, LEFT INTO MQANGALA ROAD, R INTO MQANGALA ROAD, RIGHT INTO MAPHITHA ROAD, AND RETURN AL ROAD, RIGHT INTO ROAD NO.1103, LEFT INTO ROAD NO.1204 AND PROC	IGHT INTO M ONG MAPHU	IAPHUTHA ROAD, AND RETURN ALONG MAPHITHA ROAD, LEFT JTHA ROAD, LEFT INTO MQANGALA ROAD, RIGHT INTO MABHUDA	
12.4	2202IR2202IR00049123 - 2. FROM CORNER NGQWELE ROAD AND UKHOZ HIGHWAY, AND PROCEED TO CORNER OF ROAD 1202 AND MANGOSUTI			
12.5	2202IR2202IR00049124 - FROM THE CORNER OF NGQWELE ROAD AND U MANGOSUTHU HIGHWAY, LEFT INTO JOSIAH DLAMINI ROAD, INTO ROAI PROCEED TO EZINDONGENI.			
12.6	2202IR2202IR00049125 - FROM THE CORNER OF NGOWELE ROAD AND L MANGOSUTHU HIGHWAY, LEFT INTO JOSIAH DLAMINI ROAD, RIGHT INT ROAD, LEFT INTO SCQALABA AVENUE, RIGHT INTO MPEVU ROAD, RIGH HIGHWAY AND PROCEED EZINDONGENI.	O MPEVU RO	DAD, LEFT INTOROAD NO.108075 AND RETURN, LEFT INTO MPEVU	
12.7	2202IR2202IR00049127 - FROM THE CORNER OF NGQWELE ROAD AND UMANGOSUTHU HIGHWAY, RIGHT INTO ROAD NO.1403, INTO ROAD NO.1:			
12.8	2202IR2202IR90049130 - FROM CORNER OF NGQWELE ROAD AND UKHOZI ROAD (UMLAZI STATION), ALONG NGGWELE ROAD, LEFT INTO MNAGOSUTHU HIGHWAY, LEFT INTO ROAD NO. 403, RIGHT INTO VENI YENI ROAD, RIGHT INTO SOLOMON MAHLANGU ROAD, LEFT INTO MANGOSUTHU HIGHWAY.			
12.9	2202IR2202IR00049131 - FROM ALL THE ROUTES (1-) ABOVE INTO MANGOSUTHU HIGHWAY THEN: (A) EMAWELENI LEFT INTO ROAD NO. 2003 AND PROCEED TO EMALWENI AND RETURN TO UMLAZI STATION ALONG ANY OF THE ROUTES ABOVE.			
	(B) UMSHIYENI HOSPITAL LEFT INTO ROAD LEADING TO EMSHIYENI HOSPITAL DROPPING OFF AND PICKING UP PASSENGERS AND RETURN TO UMLAZI STATION ALONG ANY OI THE ROUTES.			
	(C) EZIMBUZINI TAXI RANK: RIGHT INTO VENI YENI ROAD, INTO ROAD NO 12, INTO OLD SOUTH COAST ROAD, TO REUNION STATION TO DROP OFF PASSENGERS AND RETURN ALONG OLD SOUTH COAST ROAD, INTO ROAD NO 12 AND PROCEED TO EZIMBUZINI TAXI RANK.			
	RETURN: FROM EZIMBUZINI TAXI RANK, INTO ROAD NO 12 INTO VENI YENI, MANGOSUTHU HIGHWAY AND PROCEED ALONG ANY ROUTES (1-9) ABOVE.			
12.10	2202IR2206RK00049134 - UMLAZI TO PINETOWN.			
	11.1- VIA NEW GERMANY.			
	MANGOSUTHU HIGHWAY, № FREEWAY, № (WESTERN FREEWAY), M13, LEFT INTO EDEN ROAD, OFF-RAMP RIGHT INTO STAPLETON ROAD, LEFT INTO OLD MAIN ROAD, RIGHT INTO ESKIM ROAD, LEFT INTO SHEPSTONE ROAD, RIGHT INTO CROMPTON STREET, RIGHT INTO HILL STREET AND PROCEED TO TAXI RANK.			
	11.2- OLD MAIN ROAD.			
	MANGOSUTHU HIGHWAY, № FREEWAY, № WESTERN FREEWAY, M3 LE OLD MAIN ROAD, LEFT INTO CROMPTON STREET, RIGHT INTO HILL STR			
	11.3- WESTMEAD.			
	MANGOSUTHU HIGHWAY, № FREEWAY, № WESTERN FREEWAY, RIGHT ROAD, LEFT INTO ALEXANDER ROAD, LEFT INTO TRAFFORD ROAD, RIG RIGHT INTO CROMPTON STREET, RIGHT INTO HILL STREET AND PROCE	HT INTO GILI	LITS ROAD, LEFT INTO RICHMOND ROAD, INTO OLD MAIN ROAD,	
12.11	2202IR2202IR00049122 - M.N.R. UMLAZI WEST TAXI ASSOCIATION.			
	DURBAN METRO-DURBAN METRO.			
	FROM THE CORNER OF NOEWELE ROAD AND UKHOZI ROAD (UMLAZI S'ROAD, RIGHT INTO UKHOZI ROAD, LEFT INTO MANGOSUTHU HIGHWAY			



LGKZNG13-2022-JUN **REGION: ALL**

12.12 2202IR21004R00049133 - UMLAZI TO DURBAN.

(I)PINE STREET NORTH TAXI RANK INTO THE M4. RIGHT INTO WEST STREET, FIELD STREET, PINE STREET

(I)PINE STREET NORTH TAXI RANK INTO THE M, RIGHT INTO WEST STREET, FIELD STREET, PINE STREET (I)UNIVERSITY AVENUE TAXI RANK INTO M4, LEFT INTO MOORE ROAD, WARWICK AVENUE, ALICE STREET, SOLDIERS WAY, PINE STREET, RUSSELL STREET, LEOPOLD ROAD, MARKET ROAD, SERVICE ROAD, UNIVERSITY AVENUE TAXI RANK.
(III)POINT ROAD INTO WEST STREET, RIGHT INTO POINT ROAD, WATERFRONT, RETURN ALONG POINT ROAD, INTO SHEPSTONE STREET, BAY TERRACE, STANGER STREET, PINE STREET TO UNIVERSITY AVENUE OR PINE STREET.
(IV) DALTON TAXI RANK: M4 (SOUTHERN FREEWAY), LEFT EDWIN SWALES OFF. FAMP, RIGHT INTO SOUTH COAST ROAD, INTO EDWIN SWALES VC DRIVE, INTO UMBILO ROAD, GALE STREET, MOORE ROAD, RIGHT INTO SYDNEY ROAD/ WILLIAMS ROAD TO DALTON TAXI RANK. ALTERNATIVELY SOUTH COAST ROAD, WISELY ROAD, MAYDON ROAD, LEFT INTO MOORE ROAD, INTO WILLIAMS ROAD/SYDNEY ROAD, INTO DALTON ROAD TAXI RANK (V)CLAIRWOOD

(A) CLAIRWOOD VIA MONTCLAIR - MANGOSUTHU HIGHWAY, LEFT OLD SOUTH COAST ROAD, LEFT INTO PENDLEBURY ROAD, RIGHT INTO LEICESTER

ROAD, LEFT INTO KENYON HOWDEN ROAD, RIGHT INTO MONTCLAIR ROAD, RIGHT INTO WOOD ROAD, INTO ROLAND CHAPMAN DRIVE, RIGHT INTO BLAMEY ROAD, RIGHT INTO SOUTH COAST ROAD, MANGOSUTHU HIGHWAY...UMLAZI.

(B) CLAIRWOOD – MANGOSUTHU HIGHWAY, OLD SOUTH COAST ROAD, SOUTH COAST ROAD, RIGHT INTO SIRDAR ROAD, AND RETURN ALONG SOUTH COAST ROAD, RIGHT INTO MANGOSUTHU HIGHWAY...UMLAZI.

RESTRICTION: NO PICKING UP OF PASSENGERS WITHIN THE MONTCLAIR AREA FROM ENTERING PENDLEBURY ROAD UNTIL REACHING SOUTH COAST ROAD.

(VI) JACOBS:

(A) MANGOSUTHU HIGHWAY, M (SOUTHERN FREEWAY), HIMALAYAS ROAD OFF-RAMP, RIGHT INTO

DURANTA ROAD, LEFT INTO LANSDOWNE ROAD, RIGHT INTO LERWICK ROAD, LEFT INTO CHAMBERLAIN

ROAD, LEFT INTO BLUFF ROAD, LEFT INTO SOUTH COAST ROAD OR RETURN ALONG SOME ROUTE TO UMLAZI.

(B) JACOBS VIA WERNA- MANGOSUTHU HIGHWAY, SOUTH COAST ROAD, RIGHT INTO HIMALAYAS ROAD, CONTINUE ALONG HIMALAYAS ROAD AND

CONTINUE AS PER BOUTE (A) AROVE

CONTINUE AS PER ROUTE (A) ABOVE. (VII) BLUFF

(MI)DLOTT.

MANGOSUTHU HIGHWAY, ME (SOUTHERN FREEWAY), HIMALAYAS OFF-RAMP INTO SERVICES ROAD, RIGHT INTO DURANTA ROAD, LEFT INTO TARA
ROAD, INTO GRAYS INN ROAD, AND PROCEED RIGHT INTO TARA ROAD, INTO RICHARSON ROAD, INTO WESELY ROAD LEFT INTO LIGHTHOUSE ROA
LEFT INTO BLUFF ROAD (MI6), AND PROCEED TO SOUTH COAST ROAD LEFT INTO SOUTH COAST ROAD, RIGHT INTO MANGOSUTHU HIGHWAY AND
PROCEED TO STARTING POINT AS PER THE FORWARD ROUTE IN REVERSE.

CONDITIONS: NO PICKING UP OF PASSENGERS ALONG THE ROUTE OTHER THAN THOSE D.



LGKZNG13-2022-JUN

REGION: ALL

Application Number: APP0141589

Applicant: NN GWALA 3) ID NO. 6607020377087

1)

Association: DAMBUZA TAXI ASSOCIATION

Existing Licence Holder: NOT APPLICABLE 5) **ID NO. NOT APPLICABLE**

7) Type of application: NEW OPERATING LICENCE

Vehicle Type: MINIBUS 9)

Region: UMGUNGUNDLOVU 11)

Gazette Number: LGKZNG13-2022-JUN 2)

Applicant Address: 4) PO BOX 425 MSUNDUZI DENNISFIELD KWAZULU NATAL 3237

Existing Licence Holder Address: NOT APPLICABLE 6)

8) Operating Licence Number: LGKZN0403001750

10) 1 X 15 (SEATED) + 0 (STANDING)

22068T22068T00051985 - CHARTER SERVICE 12.1

FROM DAMBUZA TAXI RANK TO POINT WITH THE KZN ONLY. NO PICKING UP OR SETTING DOWN OF PASSENGERS EN ROUTE

12.2 22069C22068T00055648 - DAMBUZA TO PROFESSOR NYEMBEZI (SYMONS CENTRE) TAXI TERMINAL

DAMBUZA INBOUND: FROM DAMBUZA – JOBE BUTCHERY (KPE0016) TO PROFESSOR NYEMBEZI (SYMONS CENTRE) TAXI TERMINAL (KPC0093). ROUTE: DAMBUZA, MACHIBINI, MR7, MOSES MABHIDA (EDENDALE), LANGALIBALELE (LONGMARKET), BOSHOFF.

OUTBOUND: FROM PROFESSOR NYMBEZI (SYMONS CENTRE) TAXI TERMINAL (KPC0093) TO DAMBUZA - JOBE BUTCHERY (KPE0016). ROUTE: PIETERMARITZBURG, PINE, MOSES MABHIDA (EDENDALE), MR7, MACHIBISA, DAMBUZA.

INBOUND: DAMBUZA, MACHIBINI, MR7, MOSES MABHIDA (EDENDALE), LANGALIBALELE (LONGAMARKET), RETIEF, CHURCH.

B. DAMBUZA, MACHIBISA, MP7, MOSES MABHIDA (EDENDALE), LANGALIBALELE (LONGMARKET).
C. PIETERMARITZ, GARFIELD, CHURCH DAMBUZA, MACHIBISA, MR7, MOSES MABHIDA, (EDENDALE), LANGALIBALELE(LONGMARKET), PIETERMARITZ, SYMONS, CHURCH, BOSHOFF.

OUTBOUND: PIETERMARITZ, WEST STREET BUS/TAXI STATION, WEST JABU NDLOVU (LOOP), MOSES MABHIDA (EDENDALE), MP7, MACHIBISA,

DAMBUZA.

B. PIETERMARITZ, WEST STREET BUS/TAXI STATION, WEST, BURGER, MOSESE MABHIDA (EDENDALE), MF, MACHIBISA, DAMBUZA.

C. PIETERMARITZ, WEST STREET BUS/TAXI STATION, WEST, PRINCE ALFRED, CAMPSDRIFT, MOSES MABHIDA (EDENDALE), MF, MACHIBISA,

RESTRICTIONS

THE OFF- LOADING OF PASSENGERS ALONG MR7 ONLY PERMITTED BETWEEN THE CALUZA ROAD AND MACHIBISA ROAD INTERSECTION (INBOUND ROUTE AND OUTBOUND ROUTE). ON THIS SECTION OF THE ROUTE THE LOADING OF PASSENGERS IS NOT PERMITTED.

22068T22068T00055653 - DAMBUZA TO PROFESSOR NYEMBEZI (SYMONS CENTRE) TAXI TERMINAL 12.3

INFADENI IMBOUND: FROM DAMBUZA-JOBE BUTCHERY KPE001 TO PROFESSOR NYEMBEZI (SYMONS CENTRE) TAXI TERMINAL (KPŒ093). ROUTE: DAMBUZA, UNNAMED ROAD, H1, HH2, MACHIBISA, MR7, MOSES MABHIDA (EDENDALE), LANGALIBALELE (LONGAMARKET), BOSHOFF.

OUTBOUND: FROM PIETERMARTZ, PINE, MOSES MABHIDA (EDENDALE), MR7, MACHIBISA, HH2 H1, UNNAMED ROAD, DAMBUZA.

ALTERNATE ROUTING

INBOUND

A. DAMBUZA, UNNAMED ROAD, H1, HH2, MACHIBISA, MR7, MOSES MABHIDA (EDENDALE), LANGALIBALELE (LONGMARKET), RETIEF, CHURCH.

B. DAMBUZA, UNNAMED ROAD, H1, HH2, MACHIBISA, MR7, MOSES MABHIDA (EDENDALE), LANGALIBALELE (LONGMARKET), RETIEF, PIETERMARITZ,

C. DAMBUZA, UNNAMED ROAD, H1, HH2, MACHIBISA, MR7, MOSES MABHIDA (EDENDALE), LANGALIBALELE (LONGMARKET), RETIEF, CHURCH, PIETERMARTZ, SYMONS, CHURCH, BOSHOFF.

OUTROUND:

A. PIETERMARITZ, WEST STREET BUS/TAXI STATION, WEST, JABU NDLOVU (LOOP), MOSES MABHIDA (EDENDALE), MIT, MACHIBISA, HH2, H1, UNNAMED ROAD, DAMBUZA.

B. PIETERMARITZ, WEST STREET BUS/TAXI STATION, WEST, BURGER, MOSES MABHIDA (EDENDALE), MR, MACHIBISA, HH2, H1, UNNAMED ROAD,

C. PIETERMARTZ, WET STREET BUS/TAXI STATION, WEST, PRINCE ALFRED, CAMPSDRIFT, MOSES MABHIDA (EDENDALE), MR, MACHIBISA, HH2, H1, UNNAMED ROAD, DAMBUZA.

THE OFF-LOADING OF PASSENGERS ALONG MR7 ONLY PERMITTED BETWEEN THE CALUZA ROAD. AND MACHIBISA ROAD INTERSECTIONS (INBOUNDING ROUTE AND OUTBOUND ROUTE). ON THIS SECTION OF THE ROUTE THE LOADING OF PASSENGERS IS NOT PERMITTED.



LGKZNG13-2022-JUN REGION: ALL

12.4 | 22068T22068T00055654 - DAMBUZA TO PROFESSOR NYEMBEZI (SYMONS CENTRE) TAXI TERMINAL

ESITEBISINI

FROM: DAMBUZA-JOBE BUTCHERY (KPE0016) TO PROFESSOR NYEMBEZI (SYMONS CENTRE) TAXI TERMINAL (KPC0093).

INBOUND ROUTE: DAMBUZA, SITEBHISINI, MR7, MABHIDA (EDENDALE), LANGALIBALELE (LONGMARKET), BOSHOFF.

OUTBOUND FROM: PROFESSOR NYEMBEZI (SYMONS CENTRE) TAXI TERMINAL (KPC0093) TO (DESTINATION): DAMBUZA-JOBE BUTCHERY (KPE0016).
ROUTE: PIETERMARITZ, PINE, MOSES MABHIDA (EDENDALE), MR7, SITEBHISINI, DAMBUZA.

ALTERNATE ROUTING

INBOUND

A. DAMBUZA, SITEBHISINI, MR7, MOSES MABHIDA (EDENDALE), LANGALIBALELE (LONGAMARKET), RETIEF CHURCH. B. DAMBUZA, SITEBHISINI, MR7, MOSES MABHIDA (EDENDALE), LANGALIBALELE (LONGMARKET), RETIEF, PIETERMARITZ

B. DAMBUZA, SITEBHISINI, MR7, MOSES MABHIDA (EDENDALE), LANGALIBALELE (LONGMARKET), RETIEF, PIETERMARITZ C. DAMBUZA, SITEBHISINI,MR7, MOSES MABHIDA (EDENDALE), LANGALIBALELE (LONGMARKET), RETIEF PIETERMARITZ, SYMONS, CHURCH, BOCHOFE

OUTBOUND

A. PIETERMARTZ, WEST STREET BUS?TAXI STATION, WEST, JABU NDLOVU (LOOP). MOSES MABHIDA (EDENDALE), MR, SITEBHISINI, DAMBUZA.
B. PIETERMARITZ, WEST STREET BUS/TAXI STATION, WET, BURGER, MOSES MABHIDA (EDENDALE), MR, SITEBHISINI, DAMBUZA.
C. PIETERMARITZ, WEST STREET BUS/TAXI STATION, WEST, PRINCE ALFRED, CAMPSDRIFT, MOSES MABHIDA (EDENDALE), MR, SITEBHISINI, DAMBUZA.

RESTRICTIONSTHE OFF-LOADING OF PASSENGERS ALONG MR7 ONLY PERMITTED BETWEEN THE CALUZA ROAD AND MACHIBISA ROAD INTERSECTIONS (INBOUND ROUTE AND OUTBOUND ROUTE). ON THIS SECTION OF THE ROUTE THE LOADING OF PASSENGERS IS NOT PERMITTED.

12.5 | 22069C22068T00055652 - DAMBUZA TO PROFESSOR NYEMBEZI (SYMONS CENTRE) TAXI TERMINAL

MACHIBISA

INBOUND: FROM DAMBUZA JOE BUTCHERY (KPE0016) TO PROFESSOR NYEMBEZI (SYMONS CENTRE) TAXI TERMINAL (KPC0093).
ROUTE: DAMBUZA, MACHIBISA, NANTSHI, UNNMAED ROAD, HH6, HH5, V771, MACHIBISA, HADEBE, LEFT MOUNT PATRIDGE, RIGHT PATA, MACHABISA, MR7, MOSES MABHIDA (EDENDALE), LANGALIBALELE (LONGMARKET), BOSHOFF.

OUTBOUND.

FROM PROFESSOR NYEMBEZI (SYMONS CENTRE) TAXI TERMINAL (KPC0093) TO DAMBUZA-JOBE BUTCHEY (KPE0016).
ROUTE: PITERMARITZ, PINE, MOSES, MABHIDA, (EDENDALE) MR7, MACHIBISA, NANTSHI, UNNAMED ROAD, HH6, HH5, V771, MACHUBISA, HADEBE,
LEFT MOUNT PATRIDGE, RIGHT PATA, MACHIBISA, DAMBUZA.

ALTERNATE ROUTINGS

INBOUND

A. DAMBUZA, MACHIBISA, NANTSHI, UNNMAED ROAD, HH6, HH5, V771, MACHIBISA. HADEBE, LEFT MOUNT PATRIDGE, RIGHT PATA, MACHIBISA, Mff, MOSES MABHIDA (EDENDALE), (LONGMARKET), RIETIEF, CHURCH.

B. DAMBUZA, MACHIBISA, NANTSHI, UNNMAED ROAD, HH6, HH5, V771, MACHIBISA, HADEBE, LEFT MOUNT PATRIDGE, RIGHT PATA, MACHIBISA, MF, MOSES MABHIDA (EDENDALE), LANGALIBALELE (LONGAMARKET), RETIEF, PIETERMARITZ, SYMONS, CHURCH, BOSHOFF.

C. DAMBUZA, MACHIBISA, NATSHI, UNNAMED ROAD PATRIDGE, RIGHT PATA, MACHIBISA, MR, MOSES MABHIDA (EDENDALE), LANGALIBALELE (LONGMARKET), RETIEF, PIETERMARITZ, STMONS, CHURCH, BOSHOFF.

OUTBOUND

A. PIETERMARITZ, WEST STREET BUS /TAXI STATION, WEST, JABU NDLOVU (LOOP), MOSES MABHIDA (EDENDALE), MIT, MACHIBISA, NANSTHI, UNNAMED ROAD, HH6, HH5, V771, MACHIBISA, HADEBE, LEFT MOUNT PATRIDGE, RIGHT PATA, MACHIBISA, DAMBUZA.

B. PIETERMARITZ, WEST STREET BUS/TAXI STATION, WET,BURGER, MOSES MABHIDA (EDENDALE), MR, MACHIBISA, NANTSHI, UNNAMED ROAD, HH6, HH5, V771, MACHIBISA, HADEBE, LEFT MOUNT PATRIDGE, RIGHT PATA, MACHIBISA, DAMBUZA.

C. PIETERMARITZ, WEST STREET BUS/TAXI STATION, WET, PRINCE ALFRED, CAMPSDRIFT, MOSES MABHIDA (EDENDALE), MR, MACHIBISA, NANTSHI, UNNAMED ROAD, HH6, HH5, V771, MACHIBISA, HADEBE, LEFT MOUNT PATRIDGE, RIGHT PATA, MACHIBISA, DAMBUZA.

RESCRICTIONS

THE OFF-LOADING OF PASSENGERS ALONG MR7 ONLY PERMITTED BETWEEN THE CALUZA ROAD AND MACHIBISA ROAD INTERSECTIONS (INBOUND ROUTE AND OUTBOUND ROUTE). ON THIS SECTION OF THE ROUTE THE LOADING OF PASSENGERS IS NOT PERMITTED.

2)

4)

6)

8)

10)



GAZETTE

LGKZNG13-2022-JUN

REGION: ALL

Operating Licence Number: LGKZN0403001463

Gazette Number: LGKZNG13-2022-JUN

Existing Licence Holder Address:

1 X 15 (SEATED) + 0 (STANDING)

Applicant Address:

PO BOX425 MSUNDUZI KWAZULU NATAL

3237

1) Application Number: APP0141590

Applicant: NN GWALA 3)

ID NO. 6607020377087 Association: DAMBUZA TAXI ASSOCIATION

Existing Licence Holder: NOT APPLICABLE 5)

ID NO. NOT APPLICABLE

Type of application: NEW OPERATING LICENCE

Vehicle Type: MINIBUS 9)

11) Region: UMGUNGUNDLOVU

22068T22068T00051985 - CHARTER SERVICE

FROM DAMBUZA TAXI RANK TO POINT WITH THE KZN ONLY. NO PICKING UP OR SETTING DOWN OF PASSENGERS EN ROUTE.

12.2 22069C22068T00055648 - DAMBUZA TO PROFESSOR NYEMBEZI (SYMONS CENTRE) TAXI TERMINAL

12.1

DAMBUZA INBOUND: FROM DAMBUZA – JOBE BUTCHERY (KPE0016) TO PROFESSOR NYEMBEZI (SYMONS CENTRE) TAXI TERMINAL (KPC0093). ROUTE: DAMBUZA, MACHIBINI, MR7, MOSES MABHIDA (EDENDALE), LANGALIBALELE (LONGMARKET), BOSHOFF.

OUTBOUND: FROM PROFESSOR NYMBEZI (SYMONS CENTRE) TAXI TERMINAL (KPC0093) TO DAMBUZA – JOBE BUTCHERY (KPE0016). ROUTE: PIETERMARITZBURG, PINE, MOSES MABHIDA (EDENDALE), MR7, MACHIBISA, DAMBUZA.

ALTERNATE ROUTINGS.

INBOUND: DAMBUZA, MACHIBINI, MR7, MOSES MABHIDA (EDENDALE), LANGALIBALELE (LONGAMARKET), RETIEF, CHURCH.
B. DAMBUZA, MACHIBISA, MR7, MOSES MABHIDA (EDENDALE), LANGALIBALELE (LONGMARKET).
C. PIETERMARITZ, GABRIELD, CHURCH DAMBUZA, MACHIBISA, MR7, MOSES MABHIDA, (EDENDALE), LANGALIBALELE(LONGMARKET), PIETERMARITZ, SYMONS, CHURCH, BOSHOFF.

OUTBOUND: PIETERMARITZ, WEST STREET BUS/TAXI STATION, WEST JABU NDLOVU (LOOP), MOSES MABHIDA (EDENDALE), MF, MACHIBISA, DAMBUZA.

B. PIETERMARITZ, WEST STREET BUS/TAXI STATION, WEST, BURGER, MOSESE MABHIDA (EDENDALE), MF, MACHIBISA, DAMBUZA.

C. PIETERMARITZ, WEST STREET BUS/TAXI STATION, WEST, PRINCE ALFRED, CAMPSDRIFT, MOSES MABHIDA (EDENDALE), MF, MACHIBISA, DAMBUZA. DAMBUZA

RESTRICTIONS

THE OFF. LOADING OF PASSENGERS ALONG MR7 ONLY PERMITTED BETWEEN THE CALUZA ROAD AND MACHIBISA ROAD INTERSECTION (INBOUND ROUTE AND OUTBOUND ROUTE). ON THIS SECTION OF THE ROUTE THE LOADING OF PASSENGERS IS NOT PERMITTED.



LGKZNG13-2022-JUN

1) Application Number: APP0141593

3)

Applicant: SP NENE ID NO. 5612065335082 Association: SINATHING TAXI ASSOCIATION

Existing Licence Holder: NOT APPLICABLE **ID NO.** NOT APPLICABLE 5)

Type of application: NEW OPERATING LICENCE 7)

Vehicle Type: MINIBUS 9)

11) Region: UMGUNGUNDLOVU

22068T22068T00053673 - SINATHING TO RETIEF STREET TERMINAL

INBOUND FROM: SINATHING TERMINUS? MPUNGOSE (KPE0018) VIA MPUNGOSE, SINATHING, DAMBUZA, SITEBHSINI, MP7, EDENDALE, LONGMARKET TO RETIEF STREET TERMINAL (KPC0022)

2)

4)

6)

OUTBOUND FROM: RETIEF STREET TERMINAL (KPC0022) VIA RETIEF, PIETERMARITZ, WEST STREET BUS/ TAXI STATION, WEST, LOOP, EDENDALE, MR7, SITEBHSINI, DAMBUZA, SINATHING, MPUNGOSE TO SINATHING TERMINUS- MPUNGOSE (KPE018).

12.2 22068T22068T00053675 - SINATHING TO SLATTER STREET TAXI TERMINAL

> INBOUND FROM:SINATHING TERMINUS- MPUNGOSE (KPE0018) VIA MPUNGOSE, SINATHING, DAMBUZA, SITEBHSINI, MR7, EDENDALE, LONGMARKET, RETIEF, PIETERMARITZ TO SLATTER STREET TAXI TERMINAL (KP©023).
>
> OUTBOUND FROM: SLATTER STREET TAXI TERMINAL (KP©023).
>
> OUTBOUND FROM: SLATTER STREET TAXI TERMINAL (KP©023) VIA PIETERMARITZ, WEST STREET BUS/ TAXI STATION, WEST LOOP, EDENDALE, MR, SITEBHSINI, DAMBUZA, SINATHING, MPUNGOSE TO SINATHING TERMINUS (KP©018).

REGION: ALL

Gazette Number: LGKZNG13-2022-JUN

Applicant Address:

3200

PO. BOX 2388 PIETERMARITZBURG

Existing Licence Holder Address: NOT APPLICABLE Operating Licence Number: LKNKZN0122500 8) 1 X 15 (SEATED) + 0 (STANDING) 10)



LGKZNG13-2022-JUN

REGION: ALL

1)	Annlication	Number:	APP0141594

Applicant: SD RADEBE ID NO. 7605115568080 3)

Association: RESERVOIR HILLS TAXI ASSOCIATION

Existing Licence Holder: NOT APPLICABLE ID NO. NOT APPLICABLE 5)

Type of application: NEW OPERATING LICENCE 7)

Vehicle Type: MINIBUS

11) Region: DURBAN CENTRAL

Gazette Number: LGKZNG13-2022-JUN 2)

Applicant Address: 4) 152 WANDSBECK ROAD CLARE ESTATE 4091

Existing Licence Holder Address: NOT APPLICABLE 6)

Operating Licence Number: LGKZN1303000819

1 X 15 (SEATED) + 0 (STANDING) 10)

2206L821004R00049199 - RESERVOIR HILLS TO DURBAN METRO FROM RESERVOIR HILLS (DUNKELD ROAD, INTO SHANNON DRIVE, INTO ANNET DRIVE, INTO DUNKELD ROAD, BLAIR ATHOL ROAD, LEFT INTO PITLOCHRY ROAD, INTO VARSITY DRIVE, LEFT INTO MOUNTBATTEN DRIVE, RIGHT INTO UMGENI ROAD (M9), RIGHT INTO ALPINE ROAD, INTO BRICKFIELD ROAD (RESTRICTED FROM PICKING UP ON FORWARD LEG ALONG ALPINE ROAD AND BRICKFIELD ROAD) (RESTRICTED FROM SETTING DOWN ON RETURN LEG ALONG ALPINE AND BRICKFIELD ROAD), RIGHT INTO BEREA ROAD NORTH (TOLLGATE), INTO OLD DUTCH ROAD, INTO ALICE STREET, RIGHT INTO GREY STREET, LEFT INTO COMMERCIAL ROAD AND PROCEED TO RANK 81, ON COMMERCIAL ROAD CORNER FIELD STREET, AND RETURN, RIGHT INTO GARDNER STREET, RIGHT INTO PINE STREET AND PROCEED TO WESTERN FREEWAY AND RETURN TO STARTING POINT ALONG THE SAME ROUTE IN REVERSE.

8)

2206L821004R00049200 - RESERVOIR HILLS TO DURBAN METRO

1.FROM RESERVOIR HILLS (DUNKELD ROAD), INTO ANNET DRIVE, INTO SHANNON DRIVE, LEFT INTO MOUNTBATTEN DRIVE, INTO QUARRY ROAD
WEST, RIGHT INTO O'FLAHERTY ROAD, INTO CLARE ROAD, INTO RANDLES ROAD, INTO THE WESTERN FREEWAY (N), INTO BEREA ROAD NORTH
(TOLLGATE), INTO OLD DUTCH ROAD, INTO ALICE STREET, RIGHT INTO GREY STREET, LEFT INTO COMMERCIAL ROAD AND PROCEED TO RANNET ON
COMMERCIAL ROAD AND RETURN, RIGHT INTO GARDNER STREET, RIGHT INTO PINE STREET AND PROCEED TO WESTERN FREEWAY AND RETURN TO
THE STARTING POINT ALONG THE SAME ROUTE IN REVERSE. 12.2

12.3 2206L821004R00049201 - RESERVOIR HILLS TO DURBAN METRO 2206L821004H00049201 - RESERVOIR HILLS TO DURBAN METRO
FROM RESERVOIR HILLS (DUNKELD ROAD), INTO ANNET DRIVE, INTO SHANNON DRIVE, RIGHT INTO DUNKELD ROAD, LEFT INTO BLAIR ATHOL ROAD,
LEFT INTO PITLOCHRY ROAD, INTO VARSITY DRIVE, MOUNTBATTEN DRIVE, RIGHT INTO UMGENI ROAD (M9), ALONG UMGENI ROAD, INTO SOLDIERS
WAY, RIGHT INTO PINE STREET, RIGHT INTO ALBERT STREET, RIGHT INTO COMMERCIAL ROAD AND PROCEED TO RANKI ON COMMERCIAL ROAD
AND RETURN, LEFT INTO FIELD STREET, INTO UMGENI ROAD AND PROCEED TO STARTING POINT ALONG THE SAME ROUTE IN REVERSE.



REGION: ALL

LGKZNG13-2022-JUN

Application Number: APP0141622 1)

Applicant: MJ DUMA 3) ID NO. 7504106165081

Association: UMLAZI A B C AND W TAXI OWNERS ASSOCIATION

Existing Licence Holder: PHENYA DAMASIUS DUMA 5)

ID NO. 4407275470089

Gazette Number: LGKZNG13-2022-JUN 2)

Applicant Address: 4) B 1133 RD 222 UMLAZI 4031

Existing Licence Holder Address: B1191 UMLAZI T/SHIP 6) P O UMLAZI DURBAN

Operating Licence Number: LGKZN1203001792 8)

10) 1 X 13 (SEATED) + 0 (STANDING)

Type of application: NORMAL TRANSFER

Vehicle Type: MINIBUS 9) Region: NINGIZMU 2 11)

12.1 2202IR21004R00049309 - EMAWELENI TO DURBAN METRO

FROM EMANUELENI TAXI RANK ALONG ANY OF THE ROUTES TO MANGOSUTHU HIGHWAY, ALONG MANGOSUTHU HIGHAY, INTO 1702, LEFT INTO HIMALAYAS ROAD OFF RAMP, RIGHT INTO HIMALAYAS ROAD, LEFT INTO CHIEF ALBERT LUTHULI FREEWAY (M), RIGHT INTO WEST STREET, RIGHT INTO POINT ROAD, RIGHT INTO BAY TERRACE, RIGHT INTO SHEPSTONE ROAD, LEFT INTO PINE STREET, INTO RUSSELL STREET, AND PROCEED TO THE BANK IN BUSSELL STREET FROM EMAWELWENI TAXI RANK ALONG ANY OF THE ROUTES INTO AND ALONG MANGOSUTHU HIGHWAY, LEFT INTO PRINCE MSHIYENI HOSPITAL ANI

FROM EMAWELWENI TAXI RANK ALONG ANY OF THE ROUTES INTO AND ALONG MANGOSUTHU HIGHWAY, LEFT INTO PRINCE MSHIVENI HOSPITAL ANI RETURN, TURNING RIGHT INTO MANGOSUTHU HIGHWAY, LEFT INTO SIBUSISO MDAKANE ROAD, INTO PRINCE MCWAYIZENI ROAD, PROCEED TO EZIMBUZINI TAXI RANK AND RETURN TO EMAWELWENI TAXI RANK ALONG THE SAME ROUTE IN REVERSE A RETURN JOURNEY: DURBAN TO UMLAZI (A, B, C & W) "FROM THE TAXI RANK ON RUSSELL STREET, ALONG RUSSELL STREET, LEFT INTO LEOPOLD STREET, INTO MARKET ROAD, INTO CHIEF ALBERT LUTHULI FREEWAY (MM), INTO MANGOSUTHU HIGHWAY (MD) OFF RAMP, INTO MANGOSUTHU HIGHWAY, RIGHT INTO SOLOMON MAHLANGU ROAD, AND PROCEED ALONG ANY OF ROUTES IN REVERSE TO THE STARTING POINT.

FROM EZIMBUZINI TAXI RANK, RIGHT INTO PRINCE MCWAYIZENI ROAD, INTO SIBUSISO MADAKANE ROAD, LEFT INTO MANGOSUTHU HIGHWAY, RIGHT INTO SOLOMON MAHLANGU ROAD, LEFT INTO VENIYENI ROAD AND PROCEED ALONG ROUTES (I) OR (2) TO THE STARTING POINT.

12.2 2202IR238ZQM00049307 - UMLAZI TO MANGOSUTHU HIGHWAY

PROM EMAWELENI TAXI RANK (ON ROAD 2003), ALONG ROAD 2003, RIGHT INTO BLESSING MABASO ROAD, RIGHT INTO ROAD 336, RIGHT INTO ROAD NO.304, RIGHT INTO VENIYENI, RIGHT INTO SOLOMON MAHLANGU, LEFT INTO MANGOSUTHU HIGHWAY.

12.3

2202|R238Z2U00049308 - EMAWELENI TO MANGOSUTHU HIGHWAY FROM EMAWELWENI TAXI RANK (ON ROAD2003) ALONG ROAD 2003, LEFT INTO VENIYENI ROAD, RIGHT INTO ROAD NO.403 AND RETURN, RIGHT INTO SOLOMON MAHLANGU, LEFT INTO MANGOSUTHU HIGHWAY.

12.4

SOLOMON MAHLANGU, LEFT INTO MAINGOSUTHO RIGHWAT.

21004R2202IR00049310 - DURBAN TO UMLAZI (A,B,C & W)
FROM THE TAXI RANK ON RUSSELL STREET, ALONG RUSSELL STREET, LEFT INTO LEOPOLD STREET, INTO MARKET ROAD, INTO CHIEF ALBERT LUTHULI FREEWAY (M4), INTO MANGOSUTHU HIGHWAY (M30) OFF RAMP, INTO MANGOSUTHU HIGHWAY, RIGHT INTO SOLOMON MAHLANGU ROAD, AND PROCEED ALONG ANY OF ROUTES (1) OR (2) IN REVERSE TO THE STARTING POINT.

EZIMBUZINI TO UMLAZI (A, B, C & W)
FROM EZIMBUZINI TAXI RANK, RIGHT INTO PRINCE MCWAYIZENI ROAD, INTO SIBUSISO MADAKANE ROAD, LEFT INTO MANGOSUTHU HIGHWAY, RIGHT INTO SOLOMON MAHLANGU ROAD, LEFT INTO VENIYENI ROAD AND PROCEED ALONG ROUTES (1) OR (2) TO THE STARTING POINT.

12.5 220BG5220BG600192232 - EMAWELENI - EZIMBUZINI

> FROM EMAWELENI TAXI RANK ON ROAD 203 ALONG ROAD 203, LEFT INTO VEN YENI ROAD, RIGHT INTO ROAD 403 AND RETURN, RIGHT INTO SOLOMON MAHALANGU, LEFT INTO MANGOSUTHU HIGHWAY ALONG MANGOSUTHU HIGHWAY, LEFT INTO PRINCE MSHIYENI HOSPITAL AND RETURN TURNING RIGHT INTO MANGOUSUTHU HIGHWAY, LEFT INTO SIBUSISO MDAKANE ROAD INTO PRINCE MCWAYIZENI ROAD, PROCEED TO EZIMBUZINI AND RETURN TO EMAWELENI TAXI RANK ALONG THE SAME ROUTE IN REVERSE.

220BG52206LS00192231 - EMAWELENI - DURBAN 12.6

> FROM FMAWFI FNI TAXI RANK ON ROAD 203 ALONG ROAD 203. RIGHT INTO BLESSING MARASO ROAD, RIGHT INTO ROAD 336. RIGHT INTO ROAD 304. FROM EMAWELENI TAXI RANK ON ROAD 203 ALONG ROAD 203, RIGHT INTO BLESSING MABASO ROAD, RIGHT INTO ROAD 336, RIGHT INTO ROAD 304, INTO VEN, RIGHT INTO SOLOM MAHLANGU, LEFT INTO MANGOSUTHU HIGHWAY ALONG MANGOSUTHU HIGHWAY INTO RO2, LEFT INTO HIMALAYA ROAD OFF RAMP, RIGHT INTO HIMALAYA ROAD, LEFT INTO CHIEF ALBERT LUTHULI HIGHWAY (M), RIGHT INTO WEST STREET, RIGHT POINT ROAD, RIGHT INTO BAY TERRISE, RIGHT INTO SHEPSTONE ROAD, LEFT INTO PINE STREET, INTO RUSSELL STREET AND PROCEED TO RUSSELL STREET, RETURN AS FELLOW FROM TAXI RANK RUSSELL ALONG RUSSELL STREET, LUTHULI FREEWAY (M4), OFF RAMP INTO MANGOSUTHU HIGH WAY, RIGHT INTO SOLOMON MAHLANGU ROAD, INTO VEN YENI INTO ROAD304, ROAD 336, INTO BLESSING MABASO ROAD INTO ROAD 203 EMAWELENI TAXI RANK.

12.7 2202IR2202IR00049311 - CONDITIONS

1. PASSENGERS MAY BE PICKED UP AND/OR SET DOWN ONLY AT DESIGNATED TAXI RANK OR TAXI STOP, WHICH SHALL EXCLUDE BUS STOPS.

2. ON THE INBOUND TRIP TO DURBAN, NO PASSENGERS MAY BE PICKED UP EN ROUTE FROM ENTERING (ME) CHIEF ALBERT LUTHULI FREEWAY UNTIL REACHING RUSSELL STREET TAXI RANK

3. ON THE RETURN TRIP TO UMLAZI, NO PASSENGERS MAY BE SET DOWN UNTIL REACHING MANGOSUTHU HIGHWAY

4. ENTRY OR BANKING ON PRIVATE PROPERTY IS NOT PERMITTED WITHOUT WRITTEN PERMISSION OF THE LANDLORD. A COPY OF WHICH MUST BE

5. WITHOUT HAVING ENTERED INTO AN AGREEMENT WITH OTHER OPERATORS ON A COMMON ROUTE, AS CONTEMPLATED BY SECTION (2)(B) OF ACT 22 OF 2000, THE PICKING UP OR SETTING DOWN OF PASSENGERS ON SUCH ROUTE IS NOT PERMITTED. A COPY OF SUCH AGREEMENT MUST BE SUPPLIED TO THE BOARD.

6. AT RANKS, WHETHER ON – STREET OR OFF – STREET, ONLY THE TAXIS THAT CAN BE ACCOMODATED IN THE DEMARCATED AREA MAY OCCUPY THE RANK, EXCESS VEHICLES MUST HOLD ELSEWHERE AT DESIGNATED HOLDING AREAS.

7. RANK PERMITS OR LETTERS OF AUTHORITY MUST BE PRODUCED IN RESPECT OF ALL RANKS IN MUNICIPAL AREAS, IN PARTICULAR MAJOR TOWNS AND CITIES AND IN PARTICULAR INTER-PROVINCIAL DESTINATIONS.

8. THE ALLOCATION OF ANY ROUTE OR PORTION OF A ROUTE IS SUBJECT TO THE CONDITION THAT IT HAS BEEN APPROVED AND ALLOCATED IN GOOD FAITH AND THAT SUCH ROUTE WILL BE INVALID SHOULD IT TRANSPIRE THAT THE ROUTE OR PORTION THEREOF WILL, OR HAS CAUSED CONFLICT DUE TO IT HAVING BEEN APPROVED BASED ON INCORRECT OR FALSE INFORMATION SUPPLIED TO THE BOARD OR AS A RESULT OF AN ERROR. IN SUCH INSTANCE THE OPERATING LICENCE MUST BE RETURNED TO THE BOARD FOR CORRECTION.

9. THE VEHICLE MUST BE COVERED BY MOTOR VEHICLE INSURANCE AS WELL AS PERSONAL LIABILITY INSURANCE



LGKZNG13-2022-JUN

REGION: ALL

	Province of Kwazulu-Natal			
1)	Application Number: APP0141641	2)	Gazette Number: LGKZNG13-2022-JUN	
3)	Applicant: AM NGQULUNGA ID NO. 6904205780080 Association: BHEKISIZWE TAXI ASSOCIATION	4)	Applicant Address: P O BOX 605 NKANDLA 3855	
5)	Existing Licence Holder: NOT APPLICABLE ID NO. NOT APPLICABLE	6)	Existing Licence Holder Address: NOT APPLICABLE	
7)	Type of application: NEW OPERATING LICENCE	8)	Operating Licence Number: NOTAVAILABLE	
9)	Vehicle Type: MINIBUS	10)	1 X 15 (SEATED) + 0 (STANDING)	
11)	Region: KING CETSHWAYO			
12.1	2207EP1205GJ10121271 - NKANDLA TO JOHANNESBURG CBD FROM DOLWANE (NKANDLA) TAXI RANK TAKE P16/2 & P16/3 ROAD, TO R55, TURN LEFT TO R48, THEN LEFT TO R68 IN NQUTHU TO BLOOD RIVER STREET, INTO R94, UTRECHT CONTINUE TO STOP STREET, TURN RIGHT INTO P23 VOLKSRUST ROAD, INTO LAINGNEK STREET, TURN LEFT INTO JOUBERT STREET, RIGHT AGAIN INTO PIENAAR STREET IN VOLKSRUST, CONTINUE ALONG R23, INTO BOTHA STREET, RIGHT ON LOMBARD STREET, LEFT TO R23, PASS ON KROGH STREET, IN STANDERTON, CONTINUE ON R23, PASS GREYLINGSTAD, BALFOUR, TURNING RIGHT INTO NS, CONTINUE LEFT INTO M2 WEST, SET DOWN PASSENGERS, RIGHT INTO MAIN REEF ROAD, TURNING LEFT ON THE SAME STREET, JOIN JOHN PAGE ROAD, INTO JEPPE STATION, TURN LEFT INTO COMMISSIONER STREET SET DOWN PASSENGERS, CONTINUE TURN RIGHT INTO VISON STREET, SET DOWN PASSENGERS, CONTINUE TURN RIGHT INTO PLEIN STREET, SET DOWN PASSENGERS, CONTINUE INTO RIGHT INTO RISSIS STREET, SET DOWN PASSENGERS, CONTINUE TURN RIGHT INTO DE VILIERS STREET, SET DOWN PASSENGERS, CONTINUE INTO PARK CITY IN THE MUNICIPALITY OF JOHANNESBURG			
12.2	FROM PARK CITY ON THE DE VILLIERS, TURN LEFT INTO HARRISON S' INTO JOHN PAGE INTO MAIN REEF TURN INTO M2, CONTINUE LEFT INT 207/ED2006710/3/1966. DOL WANE TO DISTEDMADITZBLIDG.	O FREEWAY,	CONTINUE SAME ROUTE AS ON THE FORWARD JOURNEY.	
12.2	2207EP2206BT10121256 - DOLWANE TO PIETERMARITZBURG FROM (IKANDLA) DOL WANE TAXI RANK, TURN RIGHT ON P6/2, PICK UP AND SET DOWN, TO JOHNSONS DRIFT UP TO KRANSKOP, PICK UP ON THE STOP SIGN, TURN RIGHT SET DOWN TO JOIN R74, GO (RESTRICTED FROM PICKING UP AND SETTING DOWN) PASS KRANSKOP, BEFORE GREYTOWN, TURN LEFT TO JOIN R33, GO AHEAD TO PASS MISAPH, AT THE STOP SIGN TURN LEFT TO JOIN R33 AND GREYTOWN ROAD, BHAMBATHA ROAD, JUST BEFORE ENTERING THE TOWN (PIETERMARITZBURG), TURN RIGHT TO MASUKWANE TAXI RANK AND NOT RETURN TRIP.			
12.3	2207EP2206LS10121257 - DOLWANE TO DURBAN FROM (NKANDLA) DOLWANE TAXI RANK, TURN RIGHT O JOIN RI6/2, DOWN TO JOHNSON'S DRIFT UP TO KRANSKOP, ON THE STOP SIGN TURN RIGHT TO JOIN R74, PASS KRANSKOP, DOWN TO STANGER, PASS STANGER AND KEEP LEFT TO JOIN 12 TO DURBAN, TURN LEFT TO JOIN VICTORY STREET, TURN LEFT TO JOIN MARKET STREET, TURN LEFT TO MARKET TAXI RANK AND RETURN			
12.4	2207EP2206Y410121267 - DOLWANE TO MELMOTH FROM DOLWANE TAXI RANK, TURN LEFT TO JOIN P6/2, PICK UP AND SET DOWN PASSENGERS, GO AHEAD TILL Y-JUNCTION, WRITTEN QUDENI AND NQUTU, PICK UP AND SET DOWN PASSENGERS, TAKE THE RIGHT HAND TO JOIN P6/0, GO DOWN AND CROSS NSUZE BRIDGE, PICK UP AND SET DOWN PASSENGERS, GO AND PASS VULEKA, GO AHEAD AGAIN TILL STOP SIGN, TURN LEFT TO JOIN R6/1, GO ON AND CROSS MHLATHUZE BRIDGE, SET DOWN PASSENGERS, GO PASS KTAZA, STRAIGHT ON TILL STOP SIGN, TURN RIGHT TO JOIN R6/1, FROM ULUNDI, SET DOWN PASSENGERS, GO STRAIGHT TILL PASS GARAGE, TURN LEFT ON VICTORIA STREET, TURN LEFT AGAIN INTO MELMOTH TAXI RANK.			
12.5	2207EP2206YH10121270 - 8.DOLWANE TO ULUNDI.			
	FROM (NKANDLA) DOLWANE TAXI RANK, TURN LEFT TO JOIN Pi6/2, PICK UP AND SET DOWN PASSENGERS, GO ON TILL Y-JUNCTION WRITTEN QUDEN AND NQUTU, PICK UP AND SET DOWN PASSENGERS, TAKE THE RIGHT HAND TO JOIN 1900, PICK UP AND SET DOWN PASSENGERS, GO DOWN TILL NSUZE BRIDGE, GO ON AND PASS VULEKA TILL STOP SIGN, SET DOWN PASSENGERS ONLY, TURN LEFT TO JOIN 1903, DRIVE 1KM, TURN RIGHT TO JOIN 1808, GO ON AND CROSS MHLATHUZE BRIDGE, SET DOWN PASS KATAZA, JUST AFTER KATAZA, TURN LEFT, GO STRAIGHT PASS MTHONJANENI LODGE TILL STOP SIGN, TURN LEFT TO JOIN 1906, GO DOWN TURN RIGHT TILL UNDER RAILWAY BRIDGE, TURN RIGHT TO ULUNDI TAXI RANK AND NO RETURN TRIPS.			
12.6	2207EP22071T10121260 - DOLWANE TO ESHOWE FROM (NKANDLA) DOLWANE TAXI RANK, TURN RIGHT TO JOIN P16/3, SET DOWN, PICK UP PASSENGERS, JUST BEFORE JOHNSONS DRIFT BRIDGE, TURN LEFT TO JOIN P15, PICK UP AND SET DOWN PASSENGERS, GO AHEAD TILL NSUZE BRIDGE, PICK AND SET DOWN PASSENGERS, CROSS IT UP TO LINDELA, AT THE STOP SIGN, SET DOWN PASSENGERS ONLY, RIGHT ON P15, GO AHEAD TILL STOP SIGN P50/2, TURN RIGHT, GO STRAIGHT AND PASS GEORGE HOTEL AT ESHOWE, TAKE LEFT TO ESHOWE TAXI RANK AND RETURN.			
12.7	2207EP2207EP00121259 - DOLWANE TO NKANDLA FROM (NKANDLA) DOLWANE TAXI RANK, TURN LEFT TO JOIN PICK UP AND SET DOWN PASSENGERS #6/2, GO AHEAD TILL Y-JUNCTION, WRITTEN QUDENI AND NQUTU, TAKE THE RIGHT HAND, JOIN P30, PICK UP AND SET DOWN PASSENGERS, GO ON TILL NSUZE BRIDGE, NO PICK UP AND SET DOWN, CROSS IT GO ON AND PASS VULEKA ON THE TARRED ROAD TILL STOP SIGN, TURN RIGHT TO JOIN 150/3, GO STRAIGHT TO TOWN PASS POLICE STATION, TURN RIGHT TO NKANDLA TAXI RANK AND RETURN			
12.8	2207EP2207GY10121268 - DOLWANE TO NQUTU FROM (NKANDLA) DOLWANE TAXI RANK, TURN LEFT TO JOIN P16/2, PICK UP SET DOWN GO ON THE Y-JUNCTION, WRITTEN QUDENI AND NQUTU, TAKE THE LEFT HAND TO JOIN P16/3, PICK UP AND SET DOWN PASSENGERS, DRIVE ON TO PASS EKOMBE POLICE STATION AND HOSPITAL, PASS QUDENI TAXI RANK, PASS MACHUWNINI CLINIC, UP TO SLUTSHANA PICK UP AND SET DOWN PASSENGERS, ON THE STOP SIGN TURN LEFT TO JOIN 18/8, SET DOWN PASSENGERS AND GO STRAIGHT TO NQUTU, AT THE4 WAY STOP, TURN RIGHT TO SET DOWN PASSENGERS, TURN LEFT TO NQUTU TAXI RAN AND RETURN THE SAME AS ABOVE.			
12.9	2207EP2207KA10121258 - DOLWANE TO KRANSKOP FROM (NKANDLA) DOLWANE TAXI RANK, TURN RIGHT TO JOIN RI 6/2, PICK UP AND SET DOWN PASSENGERS TO JOHNSONS DRIFT, PICK UP AND SET DOWN PASSENGERS, CROSS THE TUGELA BRIDGE, GO UP AND PASS GCOTHOYI, PICK UP AND SET DOWN PASSENGERS, TILL TO KRANSKOP, AT THI STOP SIGN TURN RIGHT TO KRANSKOP TAXI RANK AND RETURN			



LGKZNG13-2022-JUN **REGION: ALL**

1) Application Number: APP0141642

Applicant: JR DLAMINI ID NO. 8501050699080 Association: NOT AVAILABLE 3)

Existing Licence Holder: NOT APPLICABLE ID NO. NOT APPLICABLE 5)

Type of application: NEW OPERATING LICENCE

Vehicle Type: MOTORCAR

11) Region: UTHUKELA

4)

Applicant Address: 3 KOPPIES STREET LADYSMITH 3370

Existing Licence Holder Address: NOT APPLICABLE 6)

Operating Licence Number: NOTAVAILABLE

Gazette Number: LGKZNG13-2022-JUN

1 X 4 (SEATED) + 0 (STANDING) 10)

12.1 KZPRERC2870873 - FROM NO.3 KOPPIES STREET TO PRE-ARRANGED PICK UP POINTS TO POINTS WITHIN 50KM DIRECT AND RETURN.

2)

8)



LGKZNG13-2022-JUN

REGION: ALL

1)	Application	Number:	APP0141646
----	-------------	---------	------------

Applicant: H SUNKERPARSAD ID NO. 5611035090082 3) Association: UMHLANGA ROCKS DURBAN NORTH TAXI ASSOCIATION

Existing Licence Holder: NOT APPLICABLE 5) ID NO. NOT APPLICABLE

Type of application: NEW OPERATING LICENCE

Vehicle Type: MINIBUS TAXI 9)

11) Region: GREATER NORTH

Gazette Number: LGKZNG13-2022-JUN 2)

Applicant Address: 4) 28 LAWNHAVEN AVENUE PHOENIX KWA-ZULU NATAL 4068

Existing Licence Holder Address: 6) NOT APPLICABLE

Operating Licence Number: LKNKZN0116047 8)

10) 1 X 9-16 (SEATED) + 0 (STANDING)

12.1

2206U82206LS00054238 - CENTENARY ROAD TO UMHLANGA ROCKS
FROM TAXI RANK ON MARKET ROAD, LEFT INTO ALICE STREET, INTO OLD FORT ROAD, LEFT INTO NMR AVENUE, LEFT INTO STANGER STREET INTO
MA, INTO NORTHWAY, RIGHT INTO BEACHWAY, LEFT INTO KENSINGTON DRIVE, INTO NEWPORT AVENUE, INTO WILLIAM CAMPBELL DRIVE, LEFT INTO
ADDISON DRIVE, AND CONTINUE TO UMHLANGA ROCKS DRIVE.

RETURN ALONG ADDISON DRIVE , RIGHT INTO WILLIAM CAMPBELL DRIVE , INTO NEWPORT AVENUE , INTO KENSINGTON DRIVE , RIGHT INTO MARGARET MAYTOM AVENUE AND PROCEED TO UMHLANGA ROCKS DRIVE AND RETURN TO APPROVED RANK.

2206LS2206LS00054240 - REDHILL TO LA LUCIA FROM AN APPROVED TAXI RANK ON BLACKBURN ROAD (RED HILL) ALONG BLACKBURN ROAD, INTO NORTHWAY , LEFT INTO BEACHWAY, LEFT INTO KENSINGTON DRIVE, INTO NEWPORT AVENUE, RIGHT INTO AUBREY DRIVE, LEGT INTO BACAMONT, LEGT INTO BREAMER AVENUE, RIGHT INTO AUBREY DRIVE, LEGT INTO BREAMER AVENUE, RIGHT INTO AUBREY DRIVE, LEGT INTO BREAMER AVENUE, RIGHT INTO ARMSTRONG AVENUE, AND PROCEED TO LA-LUCIA RANK, OPPOSITE LA-LUCIA MALL FROM LA-LUCIA TAXI RANK INTO ARMSTRONG AVENUE RIGHT IN WILLIAM CAMPBELL DRIVE, LEGT INTO NORTHWAY, INTO N.M. A VYENUE, INTO WALNUT ROAD, RIGHT INTO MANSFIELD ROAD, RIGHT INTO MARKET ROAD AND PROCEED TO RANK ON MARKET ROAD, RETURN ROUTE SAME AS1.

12.3 2206LS2206LS00054243 - 3. UMHLANGA ROCKS TO DURBAN CBD.

> INTO TANAGER RIGHT INTO LAGOON DRIVE, RIGHT INTO LIGHTHOUSE ROAD RIGHT INTO UMHLANGA ROCKS DRIVE, LEFT INTO ADDISON DRIVE, PROCEED TO LA-LUCIA TAXI RANK, FROM LA LUCIA TAXI RANK INTO ARMSTRONG AVENUE, LEFT INTO WILLIAM CAMPBELL DRIVE, INTO NEWPORT AVENUE, INTO KENSINGTON DRIVE, RIGHT INTO BEACH WAY, LEFT INTO NORTHWAY, INTO N.M.R. AVENUE, INTO WALNUT ROAD, RIGHT INTO ORDINANCE ROAD, INGHT INTO WARWICK AVENUE, INTO MARKET ROAD AND PROCEED TO THE RANK ON CENTENARY ROAL AND RETURN ALONG THE SAME ROUTE.

12.4 2206LS2206LS00054244 - 4. UMHLANGA VIA LA LUCIA TO DURBAN CBD.

> INTO TANAGER WAY, RIGHT INTO LAGOON DRIVE, RIGHT INTO LIGHTHOUSE ROAD, RIGHT INTO UMHLANGA ROCKS DRIVE, LEFT INTO ADDISON DRIVE, LEFT INTO WILLIAM CAMPBELL DRIVE, RIGHT INTO ARMSTRONG AVENUE AND PROCEED TO LA LUCIA TAXI RANK, BACK INTO ARMSTRONG AVENUE AND PROCEED TO LA LUCIA TAXI RANK, BACK INTO ARMSTRONG AVENUE, LEFT INTO BREAMAR AVENUE, RIGHT INTO DAVID AVENUE, RIGHT INTO BREAMAR AVENUE, RIGHT INTO AVENUE, RIGHT INTO AVENUE, RIGHT INTO MORTHWAY, INTO BLACKBURN ROAD, AND LEFT INTO NORTHCOAST ROAD INTO UMGENI ROAD, RIGHT INTO LEOPOLD STREET, RIGHT INTO WARWICK AVENUE AND PROCEED TO THE RANK IN CENTENARY ROAD.

12.5 2206LS2206LS00054245 - 5. UMHLANGA VIA REDHILL TO DURBAN CBD.

FROM: TANAGER WAY TO AN APPROVED TAXI RANK IN DURBAN INTO DURBAN, INTO TANAGER WAY, LEFT INTO LAGOON DRIVE, LEFT INTO NEWLANDS DRIVE, RIGHT INTO PARK DRIVE, LEFT INTO PROTLAND DRIVE, INTO HERALD, LEFT INTO CAMPBELL DRIVE, RIGHT INTO HERRWOOD DRIVE, INTO UMILANDA ROCKS DRIVE, RIGHT INTO NORTHWAY, INTO BLACK BURN ROAD, LEFT INTO NORTH COAST ROAD, INTO UMIGENI ROAD, RIGHT INTO LECTOR DRIVE, INTO BLACK BURN ROAD, LEFT INTO NORTH COAST ROAD, INTO UMBENI ROAD, RIGHT INTO LEOPOLD STREET, RIGHT INTO WARWICK AVENUE, INTO CENTENARY ROAD, TURN RIGHT AND PROCEED TO THE RANK ON CENTENARY



LGKZNG13-2022-JUN

REGION: ALL

1) Application Number: APP0141647

Applicant: V GABRIEL 3) ID NO. 6612255172088

Association: NORTHERN SUBURBS TAXI ASSOCIATION

Existing Licence Holder: NOT APPLICABLE 5)

ID NO. NOT APPLICABLE

Type of application: NEW OPERATING LICENCE 7)

Vehicle Type: MINIBUS 9)

11) Region: UMGUNGUNDLOVU

Gazette Number: LGKZNG13-2022-JUN 2)

Applicant Address: 4) 156 DECCAN ROAD NORTHDALE PIETERMARITZBURG 3201

Existing Licence Holder Address: 6)

Operating Licence Number: LGKZN0403001763 8)

10) 1 X 15 (SEATED) + 0 (STANDING)

22068T22068T00053106 - NORTHDALE N0.4 - OLYMPIA WAY TO FREEDOM SQUARE TERMINAL 12.1

INBOUND FROM: REGINA/RESERVOIR- NORTHDALE PRIMARY SCHOOL (KPR0017) TO FREEDOM SQUARE TERMINAL NO2—OFF CHURCH (KPC0001).

FROM REGINA, OLYMPIA, DECCAN, BALHAMBRA, NAIDOO, CHOTA MOTALA (OLD GREYTOWN), BHAMBATHA (GREYTOWN), CHURCH,

OUTBOUND FROM: FREEDOM SQUARE TERMINAL NO2 -OFF CHURCH (KPC0001) TO REGINA/RESERVOIR - NORTHDALE PRIMARY SCHOOL (KPR00017)

FROM OLD MARKET, LANGALIBALELE (LONGMARKET), MURPHY, CHURCH, BHAMBATHA (GREYTOWN), CHOTA MOTALA (OLD GREYTOWN), NAIDOO, BALHAMBRA, DECCAN, OLYMPIA, REGINA, RESERVOIR, RETURN REGINA.

ALTERNATIVE ROUTING

OUTBOUND A CHURCH, NEW GREYTOWN, OLD GREYTOWN.

RESTRICTIONS
ONLY OFF-LOADING OF PASSENGERS PERMITTED ALONG GREYTOWN ROAD FROM MANCHESTER ROAD TO OLD GREYTOWN ROAD. AND IN ONLY OFF-LOADING OF PASSENGERS PERMITTED ALONG GRETTOWN ROAD PROMIMARCHESTER ROAD TO OLD GRETTOWN ROAD, AND OHRTMAN ROAD FROM MANNING AVENUE TO ECHO ROAD. ALONG THIS SECTION OF THE ROUTE, THE LOADING OF PASSENGERS IS NOT PERMITTED.

SECONDARY ROUTES:

SECONDARY ROUTES:
ALLANDALE : KHAN - OLD GREYTOWN
BAIJOO : ALLANDALE - NAIDOO
BOSHOP: CHURCH LOOP
CORA : DECCAN _ LORNELIA
DAPHINE
DECCAN : JUDITH - OLYMPIA
DRESDA : MARION OLYMPIA
EAST: CHURCH _ LOOP
EAST : LONGMARKET _ CHURCH
FAILSWORTH
JUDITH

JUDITH

JUDITH
KHAN: LONGMARKET _ CHURCH
OLD GREYTOWN: MANCHESTER -NEW GREYTOWN
MANNING: EAST - ORTHMANN
LONGMARKET: MURPHY - EAST

LORNELIA MAINING: EAST ORTHMANN MARION

MARTHA: MINERVA- MINERVA MINERVA

MYSORE : OLD GREYTOWN TULSHI NAIDOO : KHAN – OLD GREYTOWN NERINA

OLD GREYTOWN : KHAN – BALHAMBRA
OLD GREYTOWN: MANCHESTER – NEW GREYTOWN
REGINA : RESEVIOR – KNOLL



LGKZNG13-2022-JUN

REGION: ALL

Application Number: APP0141649 1)

Applicant: S SUNKERPARSAD

ID NO. 5511060089084 Association: UMHLANGA ROCKS DURBAN NORTH TAXI

ASSOCIATION

3)

Existing Licence Holder: NOT APPLICABLE 5)

ID NO. NOT APPLICABLE

Type of application: NEW OPERATING LICENCE

Vehicle Type: MINIBUS TAXI 9)

Region: GREATER NORTH 11)

Gazette Number: LGKZNG13-2022-JUN 2)

Applicant Address: 4) 28 LAWNHAVEN AVENUE FOREST HAVEN PHOENIX 4068

Existing Licence Holder Address: 6)

NOT APPLICABLE

Operating Licence Number: LGKZN1403000192 8)

10) 1 X 9-16 (SEATED) + 0 (STANDING)

12.1

2206U82206LS00054238 - CENTENARY ROAD TO UMHLANGA ROCKS
FROM TAXI RANK ON MARKET ROAD, LEFT INTO ALICE STREET, INTO OLD FORT ROAD, LEFT INTO NMR AVENUE, LEFT INTO STANGER STREET INTO
MA, INTO NORTHWAY, RIGHT INTO BEACHWAY, LEFT INTO KENSINGTON DRIVE, INTO NEWPORT AVENUE, INTO WILLIAM CAMPBELL DRIVE, LEFT INTO
ADDISON DRIVE, AND CONTINUE TO UMHLANGA ROCKS DRIVE.

RETURN ALONG ADDISON DRIVE , RIGHT INTO WILLIAM CAMPBELL DRIVE , INTO NEWPORT AVENUE , INTO KENSINGTON DRIVE , RIGHT INTO MARGARET MAYTOM AVENUE AND PROCEED TO UMHLANGA ROCKS DRIVE AND RETURN TO APPROVED RANK.

2206LS2206LS00054240 - REDHILL TO LA LUCIA FROM AN APPROVED TAXI RANK ON BLACKBURN ROAD (RED HILL) ALONG BLACKBURN ROAD, INTO NORTHWAY , LEFT INTO BEACHWAY, LEFT INTO KENSINGTON DRIVE, INTO NEWPORT AVENUE, RIGHT INTO AUBREY DRIVE, LEGT INTO BACAMONT, LEGT INTO BREAMER AVENUE, RIGHT INTO AUBREY DRIVE, LEGT INTO BREAMER AVENUE, RIGHT INTO AUBREY DRIVE, LEGT INTO BREAMER AVENUE, RIGHT INTO ARMSTRONG AVENUE, AND PROCEED TO LA-LUCIA RANK, OPPOSITE LA-LUCIA MALL FROM LA-LUCIA TAXI RANK INTO ARMSTRONG AVENUE RIGHT IN WILLIAM CAMPBELL DRIVE, LEGT INTO NORTHWAY, INTO N.M. A VYENUE, INTO WALNUT ROAD, RIGHT INTO MANSFIELD ROAD, RIGHT INTO MARKET ROAD AND PROCEED TO RANK ON MARKET ROAD, RETURN ROUTE SAME AS1.

12.3 2206LS2206LS00054243 - 3. UMHLANGA ROCKS TO DURBAN CBD.

> INTO TANAGER RIGHT INTO LAGOON DRIVE, RIGHT INTO LIGHTHOUSE ROAD RIGHT INTO UMHLANGA ROCKS DRIVE, LEFT INTO ADDISON DRIVE, PROCEED TO LA-LUCIA TAXI RANK, FROM LA LUCIA TAXI RANK INTO ARMSTRONG AVENUE, LEFT INTO WILLIAM CAMPBELL DRIVE, INTO NEWPORT AVENUE, INTO KENSINGTON DRIVE, RIGHT INTO BEACH WAY, LEFT INTO NORTHWAY, INTO N.M.R. AVENUE, INTO WALNUT ROAD, RIGHT INTO ORDINANCE ROAD, INGHT INTO WARWICK AVENUE, INTO MARKET ROAD AND PROCEED TO THE RANK ON CENTENARY ROAL AND RETURN ALONG THE SAME ROUTE.

12.4 2206LS2206LS00054244 - 4. UMHLANGA VIA LA LUCIA TO DURBAN CBD.

> INTO TANAGER WAY, RIGHT INTO LAGOON DRIVE, RIGHT INTO LIGHTHOUSE ROAD, RIGHT INTO UMHLANGA ROCKS DRIVE, LEFT INTO ADDISON DRIVE, LEFT INTO WILLIAM CAMPBELL DRIVE, RIGHT INTO ARMSTRONG AVENUE AND PROCEED TO LA LUCIA TAXI RANK, BACK INTO ARMSTRONG AVENUE AND PROCEED TO LA LUCIA TAXI RANK, BACK INTO ARMSTRONG AVENUE, LEFT INTO BREAMAR AVENUE, RIGHT INTO DAVID AVENUE, RIGHT INTO BREAMAR AVENUE, RIGHT INTO AVENUE, RIGHT INTO AVENUE, RIGHT INTO MORTHWAY, INTO BLACKBURN ROAD, AND LEFT INTO NORTHCOAST ROAD INTO UMGENI ROAD, RIGHT INTO LEOPOLD STREET, RIGHT INTO WARWICK AVENUE AND PROCEED TO THE RANK IN CENTENARY ROAD.

12.5 2206LS2206LS00054245 - 5. UMHLANGA VIA REDHILL TO DURBAN CBD.

FROM: TANAGER WAY TO AN APPROVED TAXI RANK IN DURBAN INTO DURBAN, INTO TANAGER WAY, LEFT INTO LAGOON DRIVE, LEFT INTO NEWLANDS DRIVE , RIGHT INTO PARK DRIVE, LEFT INTO PROTLAND DRIVE , INTO HERALD, LEFT INTO CAMPBELL DRIVE, RIGHT INTO HERRWOOD DRIVE , INTO UMHLANGA ROCKS DRIVE , RIGHT INTO NORTHWAY , INTO BLACK BURN ROAD, LEFT INTO NORTH COAST ROAD, INTO UMGENI ROAD, RIGHT INTO LEOPOLD STREET , RIGHT INTO WARWICK AVENUE, INTO CENTENARY ROAD , TURN RIGHT AND PROCEED TO THE RANK ON CENTENARY

12.6 2206LS2206LS00054247 - 6. UMHLANGA VIA SOLDIERS WAY TO CENTENARY ROAD



LGKZNG13-2022-JUN

REGION: ALL

Application Number: APP0141655 1)

Applicant: A SINGH 3) ID NO. 6304125137083 Association: UMHLANGA ROCKS DURBAN NORTH TAXI ASSOCIATION

Existing Licence Holder: NOT APPLICABLE 5) ID NO. NOT APPLICABLE

Type of application: NEW OPERATING LICENCE

Vehicle Type: MINIBUS TAXI 9)

Region: GREATER NORTH 11)

Gazette Number: LGKZNG13-2022-JUN 2)

Applicant Address: 4) 28 LAWNHAVEN AVENUE FOREST HAVEN, PHOENIX KWA-ZULU NATÁL 4068

Existing Licence Holder Address: 6)

Operating Licence Number: LGKZN1403000583 8)

10) 1 X 9-16 (SEATED) + 0 (STANDING)

12.1

2206U82206LS00054238 - CENTENARY ROAD TO UMHLANGA ROCKS
FROM TAXI RANK ON MARKET ROAD, LEFT INTO ALICE STREET, INTO OLD FORT ROAD, LEFT INTO NMR AVENUE, LEFT INTO STANGER STREET INTO
MA, INTO NORTHWAY, RIGHT INTO BEACHWAY, LEFT INTO KENSINGTON DRIVE, INTO NEWPORT AVENUE, INTO WILLIAM CAMPBELL DRIVE, LEFT INTO
ADDISON DRIVE, AND CONTINUE TO UMHLANGA ROCKS DRIVE.

RETURN ALONG ADDISON DRIVE , RIGHT INTO WILLIAM CAMPBELL DRIVE , INTO NEWPORT AVENUE , INTO KENSINGTON DRIVE , RIGHT INTO MARGARET MAYTOM AVENUE AND PROCEED TO UMHLANGA ROCKS DRIVE AND RETURN TO APPROVED RANK.

2206LS2206LS00054240 - REDHILL TO LA LUCIA FROM AN APPROVED TAXI RANK ON BLACKBURN ROAD (RED HILL) ALONG BLACKBURN ROAD, INTO NORTHWAY , LEFT INTO BEACHWAY, LEFT INTO KENSINGTON DRIVE, INTO NEWPORT AVENUE, RIGHT INTO AUBREY DRIVE, LEGT INTO BACANDAMAT, LEFT INTO BREAMER AVENUE, RIGHT INTO AUBREY DRIVE, LEGT INTO BREAMER AVENUE, RIGHT INTO AUBREY DRIVE, LEGT INTO BREAMER AVENUE, RIGHT INTO ARMSTRONG AVENUE, AND PROCEED TO LA-LUCIA RANK, OPPOSITE LA-LUCIA MALL FROM LA-LUCIA TAXI RANK INTO ARMSTRONG AVENUE RIGHT IN WILLIAM CAMPBELL DRIVE, LEGT INTO NORTHWAY, INTO N.M. A VYENUE, INTO WALNUT ROAD, RIGHT INTO MANSFIELD ROAD, RIGHT INTO MARKET ROAD AND PROCEED TO RANK ON MARKET ROAD, RETURN ROUTE SAME AS1.

12.3 2206LS2206LS00054243 - 3. UMHLANGA ROCKS TO DURBAN CBD.

> INTO TANAGER RIGHT INTO LAGOON DRIVE, RIGHT INTO LIGHTHOUSE ROAD RIGHT INTO UMHLANGA ROCKS DRIVE, LEFT INTO ADDISON DRIVE, PROCEED TO LA-LUCIA TAXI RANK, FROM LA LUCIA TAXI RANK INTO ARMSTRONG AVENUE, LEFT INTO WILLIAM CAMPBELL DRIVE, INTO NEWPORT AVENUE, INTO KENSINGTON DRIVE, RIGHT INTO BEACH WAY, LEFT INTO NORTHWAY, INTO N.M.R. AVENUE, INTO WALNUT ROAD, RIGHT INTO ORDINANCE ROAD, INGHT INTO WARWICK AVENUE, INTO MARKET ROAD AND PROCEED TO THE RANK ON CENTENARY ROAL AND RETURN ALONG THE SAME ROUTE.

12.4 2206LS2206LS00054244 - 4. UMHLANGA VIA LA LUCIA TO DURBAN CBD.

> INTO TANAGER WAY, RIGHT INTO LAGOON DRIVE, RIGHT INTO LIGHTHOUSE ROAD, RIGHT INTO UMHLANGA ROCKS DRIVE, LEFT INTO ADDISON DRIVE, LEFT INTO WILLIAM CAMPBELL DRIVE, RIGHT INTO ARMSTRONG AVENUE AND PROCEED TO LA LUCIA TAXI RANK, BACK INTO ARMSTRONG AVENUE AND PROCEED TO LA LUCIA TAXI RANK, BACK INTO ARMSTRONG AVENUE, LEFT INTO BREAMAR AVENUE, RIGHT INTO DAVID AVENUE, RIGHT INTO BREAMAR AVENUE, RIGHT INTO AVENUE, RIGHT INTO AVENUE, RIGHT INTO MORTHWAY, INTO BLACKBURN ROAD, AND LEFT INTO NORTHCOAST ROAD INTO UMGENI ROAD, RIGHT INTO LEOPOLD STREET, RIGHT INTO WARWICK AVENUE AND PROCEED TO THE RANK IN CENTENARY ROAD.

12.5 2206LS2206LS00054245 - 5. UMHLANGA VIA REDHILL TO DURBAN CBD.

FROM: TANAGER WAY TO AN APPROVED TAXI RANK IN DURBAN INTO DURBAN, INTO TANAGER WAY, LEFT INTO LAGOON DRIVE, LEFT INTO NEWLANDS DRIVE , RIGHT INTO PARK DRIVE, LEFT INTO PROTLAND DRIVE , INTO HERALD, LEFT INTO CAMPBELL DRIVE, RIGHT INTO HERRWOOD DRIVE , INTO UMHLANGA ROCKS DRIVE , RIGHT INTO NORTHWAY , INTO BLACK BURN ROAD, LEFT INTO NORTH COAST ROAD, INTO UMGENI ROAD, RIGHT INTO LEOPOLD STREET , RIGHT INTO WARWICK AVENUE, INTO CENTENARY ROAD , TURN RIGHT AND PROCEED TO THE RANK ON CENTENARY

12.6 2206LS2206LS00054247 - 6. UMHLANGA VIA SOLDIERS WAY TO CENTENARY ROAD



LGKZNG13-2022-JUN

REGION: ALL

Applicant: A SINGH ID NO. 6304125137083 3) Association: UMHLANGA ROCKS DURBAN NORTH TAXI ASSOCIATION

Existing Licence Holder: NOT APPLICABLE 5) ID NO. NOT APPLICABLE

Type of application: NEW OPERATING LICENCE

Vehicle Type: MINIBUS TAXI 9)

11) Region: GREATER NORTH

Gazette Number: LGKZNG13-2022-JUN 2)

Applicant Address: 4) 28 LAWNHAVEN AVENUE FOREST HAVEN, PHOENIX KWA-ZULU NATÁL 4068

Existing Licence Holder Address: 6)

Operating Licence Number: LGKZN1403001276 8)

10) 1 X 9-16 (SEATED) + 0 (STANDING)

12.1

2206U82206LS00054238 - CENTENARY ROAD TO UMHLANGA ROCKS
FROM TAXI RANK ON MARKET ROAD, LEFT INTO ALICE STREET, INTO OLD FORT ROAD, LEFT INTO NMR AVENUE, LEFT INTO STANGER STREET INTO
MA, INTO NORTHWAY, RIGHT INTO BEACHWAY, LEFT INTO KENSINGTON DRIVE, INTO NEWPORT AVENUE, INTO WILLIAM CAMPBELL DRIVE, LEFT INTO
ADDISON DRIVE, AND CONTINUE TO UMHLANGA ROCKS DRIVE.

RETURN ALONG ADDISON DRIVE , RIGHT INTO WILLIAM CAMPBELL DRIVE , INTO NEWPORT AVENUE , INTO KENSINGTON DRIVE , RIGHT INTO MARGARET MAYTOM AVENUE AND PROCEED TO UMHLANGA ROCKS DRIVE AND RETURN TO APPROVED RANK.

2206LS2206LS00054240 - REDHILL TO LA LUCIA FROM AN APPROVED TAXI RANK ON BLACKBURN ROAD (RED HILL) ALONG BLACKBURN ROAD, INTO NORTHWAY , LEFT INTO BEACHWAY, LEFT INTO KENSINGTON DRIVE, INTO NEWPORT AVENUE, RIGHT INTO AUBREY DRIVE, LEGT INTO BACANDAMAT, LEFT INTO BREAMER AVENUE, RIGHT INTO AUBREY DRIVE, LEGT INTO BREAMER AVENUE, RIGHT INTO ARMSTRONG AVENUE, AND PROCEED TO LA-LUCIA RANK, OPPOSITE LA-LUCIA MALL FROM LA-LUCIA TAXI RANK INTO ARMSTRONG AVENUE RIGHT IN WILLIAM CAMPBELL DRIVE, LEFT INTO ADDISON DRIVE LEFT INTO UMHLANGA ROCKS DRIVE, LEFT INTO NORTHWAY, INTO N.M. A VENUE, INTO WALNUT ROAD, RIGHT INTO MANSFIELD ROAD, RIGHT INTO MARKET ROAD AND PROCEED TO RANK ON MARKET ROAD, RETURN ROUTE SAME AS1.

12.3 2206LS2206LS00054243 - 3. UMHLANGA ROCKS TO DURBAN CBD.

> INTO TANAGER RIGHT INTO LAGOON DRIVE, RIGHT INTO LIGHTHOUSE ROAD RIGHT INTO UMHLANGA ROCKS DRIVE, LEFT INTO ADDISON DRIVE, PROCEED TO LA-LUCIA TAXI RANK, FROM LA LUCIA TAXI RANK INTO ARMSTRONG AVENUE, LEFT INTO WILLIAM CAMPBELL DRIVE, INTO NEWPORT AVENUE, INTO KENSINGTON DRIVE, RIGHT INTO BEACH WAY, LEFT INTO NORTHWAY, INTO N.M.R. AVENUE, INTO WALNUT ROAD, RIGHT INTO ORDINANCE ROAD, INGHT INTO WARWICK AVENUE, INTO MARKET ROAD AND PROCEED TO THE RANK ON CENTENARY ROAL AND RETURN ALONG THE SAME ROUTE.

12.4 2206LS2206LS00054244 - 4. UMHLANGA VIA LA LUCIA TO DURBAN CBD.

> INTO TANAGER WAY, RIGHT INTO LAGOON DRIVE, RIGHT INTO LIGHTHOUSE ROAD, RIGHT INTO UMHLANGA ROCKS DRIVE, LEFT INTO ADDISON DRIVE, LEFT INTO WILLIAM CAMPBELL DRIVE, RIGHT INTO ARMSTRONG AVENUE AND PROCEED TO LA LUCIA TAXI RANK, BACK INTO ARMSTRONG AVENUE AND PROCEED TO LA LUCIA TAXI RANK, BACK INTO ARMSTRONG AVENUE, LEFT INTO BREAMAR AVENUE, RIGHT INTO DAVID AVENUE, RIGHT INTO BREAMAR AVENUE, RIGHT INTO AVENUE, RIGHT INTO AVENUE, RIGHT INTO MORTHWAY, INTO BLACKBURN ROAD, AND LEFT INTO NORTHCOAST ROAD INTO UMGENI ROAD, RIGHT INTO LEOPOLD STREET, RIGHT INTO WARWICK AVENUE AND PROCEED TO THE RANK IN CENTENARY ROAD.

12.5 2206LS2206LS00054245 - 5. UMHLANGA VIA REDHILL TO DURBAN CBD.

FROM: TANAGER WAY TO AN APPROVED TAXI RANK IN DURBAN INTO DURBAN, INTO TANAGER WAY, LEFT INTO LAGOON DRIVE, LEFT INTO NEWLANDS DRIVE , RIGHT INTO PARK DRIVE, LEFT INTO PROTLAND DRIVE , INTO HERALD, LEFT INTO CAMPBELL DRIVE, RIGHT INTO HERRWOOD DRIVE , INTO UMHLANGA ROCKS DRIVE , RIGHT INTO NORTHWAY , INTO BLACK BURN ROAD, LEFT INTO NORTH COAST ROAD, INTO UMGENI ROAD, RIGHT INTO LEOPOLD STREET , RIGHT INTO WARWICK AVENUE, INTO CENTENARY ROAD , TURN RIGHT AND PROCEED TO THE RANK ON CENTENARY

12.6 2206LS2206LS00054247 - 6. UMHLANGA VIA SOLDIERS WAY TO CENTENARY ROAD



LGKZNG13-2022-JUN

REGION: ALL

Application Number: APP0141657 1)

Applicant: A SINGH 3) ID NO. 6304125137083 Association: UMHLANGA ROCKS DURBAN NORTH TAXI ASSOCIATION

Existing Licence Holder: NOT APPLICABLE 5) ID NO. NOT APPLICABLE

Type of application: NEW OPERATING LICENCE

Vehicle Type: MINIBUS TAXI 9)

Region: GREATER NORTH 11)

Gazette Number: LGKZNG13-2022-JUN 2)

Applicant Address: 4) 28 LAWNHAVEN AVENUE FOREST HAVEN, PHOENIX KWA-ZULU NATÁL 4068

Existing Licence Holder Address: 6)

Operating Licence Number: LKNKZN0116696 8)

10) 1 X 9-16 (SEATED) + 0 (STANDING)

12.1

2206U82206LS00054238 - CENTENARY ROAD TO UMHLANGA ROCKS
FROM TAXI RANK ON MARKET ROAD, LEFT INTO ALICE STREET, INTO OLD FORT ROAD, LEFT INTO NMR AVENUE, LEFT INTO STANGER STREET INTO
MA, INTO NORTHWAY, RIGHT INTO BEACHWAY, LEFT INTO KENSINGTON DRIVE, INTO NEWPORT AVENUE, INTO WILLIAM CAMPBELL DRIVE, LEFT INTO
ADDISON DRIVE, AND CONTINUE TO UMHLANGA ROCKS DRIVE.

RETURN ALONG ADDISON DRIVE , RIGHT INTO WILLIAM CAMPBELL DRIVE , INTO NEWPORT AVENUE , INTO KENSINGTON DRIVE , RIGHT INTO MARGARET MAYTOM AVENUE AND PROCEED TO UMHLANGA ROCKS DRIVE AND RETURN TO APPROVED RANK.

2206LS2206LS00054240 - REDHILL TO LA LUCIA FROM AN APPROVED TAXI RANK ON BLACKBURN ROAD (RED HILL) ALONG BLACKBURN ROAD, INTO NORTHWAY , LEFT INTO BEACHWAY, LEFT INTO KENSINGTON DRIVE, INTO NEWPORT AVENUE, RIGHT INTO AUBREY DRIVE, LEGT INTO BACANDAMAT, LEFT INTO BREAMER AVENUE, RIGHT INTO AUBREY DRIVE, LEGT INTO BREAMER AVENUE, RIGHT INTO AUBREY DRIVE, LEGT INTO BREAMER AVENUE, RIGHT INTO ARMSTRONG AVENUE, AND PROCEED TO LA-LUCIA RANK, OPPOSITE LA-LUCIA MALL FROM LA-LUCIA TAXI RANK INTO ARMSTRONG AVENUE RIGHT IN WILLIAM CAMPBELL DRIVE, LEGT INTO NORTHWAY, INTO N.M. A VYENUE, INTO WALNUT ROAD, RIGHT INTO MANSFIELD ROAD, RIGHT INTO MARKET ROAD AND PROCEED TO RANK ON MARKET ROAD, RETURN ROUTE SAME AS1.

12.3 2206LS2206LS00054243 - 3. UMHLANGA ROCKS TO DURBAN CBD.

> INTO TANAGER RIGHT INTO LAGOON DRIVE, RIGHT INTO LIGHTHOUSE ROAD RIGHT INTO UMHLANGA ROCKS DRIVE, LEFT INTO ADDISON DRIVE, PROCEED TO LA-LUCIA TAXI RANK, FROM LA LUCIA TAXI RANK INTO ARMSTRONG AVENUE, LEFT INTO WILLIAM CAMPBELL DRIVE, INTO NEWPORT AVENUE, INTO KENSINGTON DRIVE, RIGHT INTO BEACH WAY, LEFT INTO NORTHWAY, INTO N.M.R. AVENUE, INTO WALNUT ROAD, RIGHT INTO ORDINANCE ROAD, INGHT INTO WARWICK AVENUE, INTO MARKET ROAD AND PROCEED TO THE RANK ON CENTENARY ROAL AND RETURN ALONG THE SAME ROUTE.

12.4 2206LS2206LS00054244 - 4. UMHLANGA VIA LA LUCIA TO DURBAN CBD.

INTO TANAGER WAY, RIGHT INTO LAGOON DRIVE, RIGHT INTO LIGHTHOUSE ROAD, RIGHT INTO UMHLANGA ROCKS DRIVE, LEFT INTO ADDISON DRIVE, LEFT INTO WILLIAM CAMPBELL DRIVE, RIGHT INTO ARMSTRONG AVENUE AND PROCEED TO LA LUCIA TAXI RANK, BACK INTO ARMSTRONG AVENUE AND PROCEED TO LA LUCIA TAXI RANK, BACK INTO ARMSTRONG AVENUE, LEFT INTO BREAMAR AVENUE, RIGHT INTO DAVID AVENUE, RIGHT INTO BREAMAR AVENUE, RIGHT INTO AVENUE, RIGHT INTO AVENUE, RIGHT INTO MORTHWAY, INTO BLACKBURN ROAD, AND LEFT INTO NORTHCOAST ROAD INTO UMGENI ROAD, RIGHT INTO LEOPOLD STREET, RIGHT INTO WARWICK AVENUE AND PROCEED TO THE RANK IN CENTENARY ROAD.

12.5 2206LS2206LS00054245 - 5. UMHLANGA VIA REDHILL TO DURBAN CBD.

FROM: TANAGER WAY TO AN APPROVED TAXI RANK IN DURBAN INTO DURBAN, INTO TANAGER WAY, LEFT INTO LAGOON DRIVE, LEFT INTO NEWLANDS DRIVE , RIGHT INTO PARK DRIVE, LEFT INTO PROTLAND DRIVE , INTO HERALD, LEFT INTO CAMPBELL DRIVE, RIGHT INTO HERRWOOD DRIVE , INTO UMHLANGA ROCKS DRIVE , RIGHT INTO NORTHWAY , INTO BLACK BURN ROAD, LEFT INTO NORTH COAST ROAD, INTO UMGENI ROAD, RIGHT INTO LEOPOLD STREET , RIGHT INTO WARWICK AVENUE, INTO CENTENARY ROAD , TURN RIGHT AND PROCEED TO THE RANK ON CENTENARY

12.6 2206LS2206LS00054247 - 6. UMHLANGA VIA SOLDIERS WAY TO CENTENARY ROAD



LGKZNG13-2022-JUN

REGION: ALL

Applicant: S SUNKERPARSAD ID NO. 5511060089084 3)

Association: UMHLANGA ROCKS DURBAN NORTH TAXI ASSOCIATION

Existing Licence Holder: NOT APPLICABLE 5)

ID NO. NOT APPLICABLE

Type of application: NEW OPERATING LICENCE

Vehicle Type: MINIBUS TAXI 9)

11) Region: GREATER NORTH

Gazette Number: LGKZNG13-2022-JUN 2)

Applicant Address: 4) 28 LAWN HAVEN AVENUE FOREST HAVEN PHOENIX 4068

Existing Licence Holder Address: 6)

NOT APPLICABLE

Operating Licence Number: LKNKZN0116701 8)

10) 1 X 9-16 (SEATED) + 0 (STANDING)

12.1

2206U82206LS00054238 - CENTENARY ROAD TO UMHLANGA ROCKS
FROM TAXI RANK ON MARKET ROAD, LEFT INTO ALICE STREET, INTO OLD FORT ROAD, LEFT INTO NMR AVENUE, LEFT INTO STANGER STREET INTO
MA, INTO NORTHWAY, RIGHT INTO BEACHWAY, LEFT INTO KENSINGTON DRIVE, INTO NEWPORT AVENUE, INTO WILLIAM CAMPBELL DRIVE, LEFT INTO
ADDISON DRIVE, AND CONTINUE TO UMHLANGA ROCKS DRIVE.

RETURN ALONG ADDISON DRIVE , RIGHT INTO WILLIAM CAMPBELL DRIVE , INTO NEWPORT AVENUE , INTO KENSINGTON DRIVE , RIGHT INTO MARGARET MAYTOM AVENUE AND PROCEED TO UMHLANGA ROCKS DRIVE AND RETURN TO APPROVED RANK.

2206LS2206LS00054240 - REDHILL TO LA LUCIA FROM AN APPROVED TAXI RANK ON BLACKBURN ROAD (RED HILL) ALONG BLACKBURN ROAD, INTO NORTHWAY , LEFT INTO BEACHWAY, LEFT INTO KENSINGTON DRIVE, INTO NEWPORT AVENUE, RIGHT INTO AUBREY DRIVE, LEGT INTO BACANDAMAT, LEFT INTO BREAMER AVENUE, RIGHT INTO AUBREY DRIVE, LEGT INTO BREAMER AVENUE, RIGHT INTO ARMSTRONG AVENUE, AND PROCEED TO LA-LUCIA RANK, OPPOSITE LA-LUCIA MALL FROM LA-LUCIA TAXI RANK INTO ARMSTRONG AVENUE RIGHT IN WILLIAM CAMPBELL DRIVE, LEFT INTO ADDISON DRIVE LEFT INTO UMHLANGA ROCKS DRIVE, LEFT INTO NORTHWAY, INTO N.M. A VENUE, INTO WALNUT ROAD, RIGHT INTO MANSFIELD ROAD, RIGHT INTO MARKET ROAD AND PROCEED TO RANK ON MARKET ROAD, RETURN ROUTE SAME AS1.

12.3 2206LS2206LS00054243 - 3. UMHLANGA ROCKS TO DURBAN CBD.

> INTO TANAGER RIGHT INTO LAGOON DRIVE, RIGHT INTO LIGHTHOUSE ROAD RIGHT INTO UMHLANGA ROCKS DRIVE, LEFT INTO ADDISON DRIVE, PROCEED TO LA-LUCIA TAXI RANK, FROM LA LUCIA TAXI RANK INTO ARMSTRONG AVENUE, LEFT INTO WILLIAM CAMPBELL DRIVE, INTO NEWPORT AVENUE, INTO KENSINGTON DRIVE, RIGHT INTO BEACH WAY, LEFT INTO NORTHWAY, INTO N.M.R. AVENUE, INTO WALNUT ROAD, RIGHT INTO ORDINANCE ROAD, INGHT INTO WARWICK AVENUE, INTO MARKET ROAD AND PROCEED TO THE RANK ON CENTENARY ROAL AND RETURN ALONG THE SAME ROUTE.

12.4 2206LS2206LS00054244 - 4. UMHLANGA VIA LA LUCIA TO DURBAN CBD.

> INTO TANAGER WAY, RIGHT INTO LAGOON DRIVE, RIGHT INTO LIGHTHOUSE ROAD, RIGHT INTO UMHLANGA ROCKS DRIVE, LEFT INTO ADDISON DRIVE, LEFT INTO WILLIAM CAMPBELL DRIVE, RIGHT INTO ARMSTRONG AVENUE AND PROCEED TO LA LUCIA TAXI RANK, BACK INTO ARMSTRONG AVENUE AND PROCEED TO LA LUCIA TAXI RANK, BACK INTO ARMSTRONG AVENUE, LEFT INTO BREAMAR AVENUE, RIGHT INTO DAVID AVENUE, RIGHT INTO BREAMAR AVENUE, RIGHT INTO AVENUE, RIGHT INTO AVENUE, RIGHT INTO MORTHWAY, INTO BLACKBURN ROAD, AND LEFT INTO NORTHCOAST ROAD INTO UMGENI ROAD, RIGHT INTO LEOPOLD STREET, RIGHT INTO WARWICK AVENUE AND PROCEED TO THE RANK IN CENTENARY ROAD.

12.5 2206LS2206LS00054245 - 5. UMHLANGA VIA REDHILL TO DURBAN CBD.

FROM: TANAGER WAY TO AN APPROVED TAXI RANK IN DURBAN INTO DURBAN, INTO TANAGER WAY, LEFT INTO LAGOON DRIVE, LEFT INTO NEWLANDS DRIVE , RIGHT INTO PARK DRIVE, LEFT INTO PROTLAND DRIVE , INTO HERALD, LEFT INTO CAMPBELL DRIVE, RIGHT INTO HERRWOOD DRIVE , INTO UMHLANGA ROCKS DRIVE , RIGHT INTO NORTHWAY , INTO BLACK BURN ROAD, LEFT INTO NORTH COAST ROAD, INTO UMGENI ROAD, RIGHT INTO LEOPOLD STREET , RIGHT INTO WARWICK AVENUE, INTO CENTENARY ROAD , TURN RIGHT AND PROCEED TO THE RANK ON CENTENARY

12.6 2206LS2206LS00054247 - 6. UMHLANGA VIA SOLDIERS WAY TO CENTENARY ROAD



LGKZNG13-2022-JUN

REGION: ALL

Application Number: APP0141659 1)

Applicant: S SUNKERPARSAD 3)

ID NO. 5511060089084 Association: UMHLANGA ROCKS DURBAN NORTH TAXI

ASSOCIATION

Existing Licence Holder: NOT APPLICABLE 5)

ID NO. NOT APPLICABLE

Type of application: NEW OPERATING LICENCE

Vehicle Type: MINIBUS TAXI 9)

Region: GREATER NORTH 11)

Gazette Number: LGKZNG13-2022-JUN 2)

Applicant Address: 4) 28 LAWNHAVEN AVENUE FOREST HAVEN PHOENIX 4068

Existing Licence Holder Address: 6)

NOT APPLICABLE

Operating Licence Number: LKNKZN0116702 8)

10) 1 X 9-16 (SEATED) + 0 (STANDING)

12.1

2206U82206LS00054238 - CENTENARY ROAD TO UMHLANGA ROCKS
FROM TAXI RANK ON MARKET ROAD, LEFT INTO ALICE STREET, INTO OLD FORT ROAD, LEFT INTO NMR AVENUE, LEFT INTO STANGER STREET INTO
MA, INTO NORTHWAY, RIGHT INTO BEACHWAY, LEFT INTO KENSINGTON DRIVE, INTO NEWPORT AVENUE, INTO WILLIAM CAMPBELL DRIVE, LEFT INTO
ADDISON DRIVE, AND CONTINUE TO UMHLANGA ROCKS DRIVE.

RETURN ALONG ADDISON DRIVE , RIGHT INTO WILLIAM CAMPBELL DRIVE , INTO NEWPORT AVENUE , INTO KENSINGTON DRIVE , RIGHT INTO MARGARET MAYTOM AVENUE AND PROCEED TO UMHLANGA ROCKS DRIVE AND RETURN TO APPROVED RANK.

2206LS2206LS00054240 - REDHILL TO LA LUCIA FROM AN APPROVED TAXI RANK ON BLACKBURN ROAD (RED HILL) ALONG BLACKBURN ROAD, INTO NORTHWAY , LEFT INTO BEACHWAY, LEFT INTO KENSINGTON DRIVE, INTO NEWPORT AVENUE, RIGHT INTO AUBREY DRIVE, LEGT INTO BACANDAMAT, LEFT INTO BREAMER AVENUE, RIGHT INTO AUBREY DRIVE, LEGT INTO BREAMER AVENUE, RIGHT INTO AUBREY DRIVE, LEGT INTO BREAMER AVENUE, RIGHT INTO ARMSTRONG AVENUE, AND PROCEED TO LA-LUCIA RANK, OPPOSITE LA-LUCIA MALL FROM LA-LUCIA TAXI RANK INTO ARMSTRONG AVENUE RIGHT IN WILLIAM CAMPBELL DRIVE, LEGT INTO NORTHWAY, INTO N.M. A VYENUE, INTO WALNUT ROAD, RIGHT INTO MANSFIELD ROAD, RIGHT INTO MARKET ROAD AND PROCEED TO RANK ON MARKET ROAD, RETURN ROUTE SAME AS1.

12.3 2206LS2206LS00054243 - 3. UMHLANGA ROCKS TO DURBAN CBD.

> INTO TANAGER RIGHT INTO LAGOON DRIVE, RIGHT INTO LIGHTHOUSE ROAD RIGHT INTO UMHLANGA ROCKS DRIVE, LEFT INTO ADDISON DRIVE, PROCEED TO LA-LUCIA TAXI RANK, FROM LA LUCIA TAXI RANK INTO ARMSTRONG AVENUE, LEFT INTO WILLIAM CAMPBELL DRIVE, INTO NEWPORT AVENUE, INTO KENSINGTON DRIVE, RIGHT INTO BEACH WAY, LEFT INTO NORTHWAY, INTO N.M.R. AVENUE, INTO WALNUT ROAD, RIGHT INTO ORDINANCE ROAD, INGHT INTO WARWICK AVENUE, INTO MARKET ROAD AND PROCEED TO THE RANK ON CENTENARY ROAL AND RETURN ALONG THE SAME ROUTE.

12.4 2206LS2206LS00054244 - 4. UMHLANGA VIA LA LUCIA TO DURBAN CBD.

> INTO TANAGER WAY, RIGHT INTO LAGOON DRIVE, RIGHT INTO LIGHTHOUSE ROAD, RIGHT INTO UMHLANGA ROCKS DRIVE, LEFT INTO ADDISON DRIVE, LEFT INTO WILLIAM CAMPBELL DRIVE, RIGHT INTO ARMSTRONG AVENUE AND PROCEED TO LA LUCIA TAXI RANK, BACK INTO ARMSTRONG AVENUE AND PROCEED TO LA LUCIA TAXI RANK, BACK INTO ARMSTRONG AVENUE, LEFT INTO BREAMAR AVENUE, RIGHT INTO DAVID AVENUE, RIGHT INTO BREAMAR AVENUE, RIGHT INTO AVENUE, RIGHT INTO AVENUE, RIGHT INTO MORTHWAY, INTO BLACKBURN ROAD, AND LEFT INTO NORTHCOAST ROAD INTO UMGENI ROAD, RIGHT INTO LEOPOLD STREET, RIGHT INTO WARWICK AVENUE AND PROCEED TO THE RANK IN CENTENARY ROAD.

12.5 2206LS2206LS00054245 - 5. UMHLANGA VIA REDHILL TO DURBAN CBD.

FROM: TANAGER WAY TO AN APPROVED TAXI RANK IN DURBAN INTO DURBAN, INTO TANAGER WAY, LEFT INTO LAGOON DRIVE, LEFT INTO NEWLANDS DRIVE , RIGHT INTO PARK DRIVE, LEFT INTO PROTLAND DRIVE , INTO HERALD, LEFT INTO CAMPBELL DRIVE, RIGHT INTO HERRWOOD DRIVE , INTO UMHLANGA ROCKS DRIVE , RIGHT INTO NORTHWAY , INTO BLACK BURN ROAD, LEFT INTO NORTH COAST ROAD, INTO UMGENI ROAD, RIGHT INTO LEOPOLD STREET , RIGHT INTO WARWICK AVENUE, INTO CENTENARY ROAD , TURN RIGHT AND PROCEED TO THE RANK ON CENTENARY

12.6 2206LS2206LS00054247 - 6. UMHLANGA VIA SOLDIERS WAY TO CENTENARY ROAD



LGKZNG13-2022-JUN

REGION: ALL

Application Number: APP0141662 1)

Applicant: S SUNKERPARSAD

ID NO. 5511060089084 Association: UMHLANGA ROCKS DURBAN NORTH TAXI

ASSOCIATION

3)

Existing Licence Holder: NOT APPLICABLE 5)

ID NO. NOT APPLICABLE

Type of application: NEW OPERATING LICENCE

Vehicle Type: MINIBUS TAXI 9)

Region: GREATER NORTH 11)

Gazette Number: LGKZNG13-2022-JUN 2)

Applicant Address: 4) 28 LAWNHAVEN AVENUE FOREST HAVEN PHOENIX 4068

Existing Licence Holder Address: 6)

NOT APPLICABLE

Operating Licence Number: LKNKZN0149206 8)

10) 1 X 9-16 (SEATED) + 0 (STANDING)

12.1

2206U82206LS00054238 - CENTENARY ROAD TO UMHLANGA ROCKS
FROM TAXI RANK ON MARKET ROAD, LEFT INTO ALICE STREET, INTO OLD FORT ROAD, LEFT INTO NMR AVENUE, LEFT INTO STANGER STREET INTO
MA, INTO NORTHWAY, RIGHT INTO BEACHWAY, LEFT INTO KENSINGTON DRIVE, INTO NEWPORT AVENUE, INTO WILLIAM CAMPBELL DRIVE, LEFT INTO
ADDISON DRIVE, AND CONTINUE TO UMHLANGA ROCKS DRIVE.

RETURN ALONG ADDISON DRIVE , RIGHT INTO WILLIAM CAMPBELL DRIVE , INTO NEWPORT AVENUE , INTO KENSINGTON DRIVE , RIGHT INTO MARGARET MAYTOM AVENUE AND PROCEED TO UMHLANGA ROCKS DRIVE AND RETURN TO APPROVED RANK.

2206LS2206LS00054240 - REDHILL TO LA LUCIA FROM AN APPROVED TAXI RANK ON BLACKBURN ROAD (RED HILL) ALONG BLACKBURN ROAD, INTO NORTHWAY , LEFT INTO BEACHWAY, LEFT INTO KENSINGTON DRIVE, INTO NEWPORT AVENUE, RIGHT INTO AUBREY DRIVE, LEGT INTO BACANDAMAT, LEFT INTO BREAMER AVENUE, RIGHT INTO AUBREY DRIVE, LEGT INTO BREAMER AVENUE, RIGHT INTO ARMSTRONG AVENUE, AND PROCEED TO LA-LUCIA RANK, OPPOSITE LA-LUCIA MALL FROM LA-LUCIA TAXI RANK INTO ARMSTRONG AVENUE RIGHT IN WILLIAM CAMPBELL DRIVE, LEFT INTO ADDISON DRIVE LEFT INTO UMHLANGA ROCKS DRIVE, LEFT INTO NORTHWAY, INTO N.M. A VENUE, INTO WALNUT ROAD, RIGHT INTO MANSFIELD ROAD, RIGHT INTO MARKET ROAD AND PROCEED TO RANK ON MARKET ROAD, RETURN ROUTE SAME AS1.

12.3 2206LS2206LS00054243 - 3. UMHLANGA ROCKS TO DURBAN CBD.

> INTO TANAGER RIGHT INTO LAGOON DRIVE, RIGHT INTO LIGHTHOUSE ROAD RIGHT INTO UMHLANGA ROCKS DRIVE, LEFT INTO ADDISON DRIVE, PROCEED TO LA-LUCIA TAXI RANK, FROM LA LUCIA TAXI RANK INTO ARMSTRONG AVENUE, LEFT INTO WILLIAM CAMPBELL DRIVE, INTO NEWPORT AVENUE, INTO KENSINGTON DRIVE, RIGHT INTO BEACH WAY, LEFT INTO NORTHWAY, INTO N.M.R. AVENUE, INTO WALNUT ROAD, RIGHT INTO ORDINANCE ROAD, INGHT INTO WARWICK AVENUE, INTO MARKET ROAD AND PROCEED TO THE RANK ON CENTENARY ROAL AND RETURN ALONG THE SAME ROUTE.

12.4 2206LS2206LS00054244 - 4. UMHLANGA VIA LA LUCIA TO DURBAN CBD.

> INTO TANAGER WAY, RIGHT INTO LAGOON DRIVE, RIGHT INTO LIGHTHOUSE ROAD, RIGHT INTO UMHLANGA ROCKS DRIVE, LEFT INTO ADDISON DRIVE, LEFT INTO WILLIAM CAMPBELL DRIVE, RIGHT INTO ARMSTRONG AVENUE AND PROCEED TO LA LUCIA TAXI RANK, BACK INTO ARMSTRONG AVENUE AND PROCEED TO LA LUCIA TAXI RANK, BACK INTO ARMSTRONG AVENUE, LEFT INTO BREAMAR AVENUE, RIGHT INTO DAVID AVENUE, RIGHT INTO BREAMAR AVENUE, RIGHT INTO AVENUE, RIGHT INTO AVENUE, RIGHT INTO MORTHWAY, INTO BLACKBURN ROAD, AND LEFT INTO NORTHCOAST ROAD INTO UMGENI ROAD, RIGHT INTO LEOPOLD STREET, RIGHT INTO WARWICK AVENUE AND PROCEED TO THE RANK IN CENTENARY ROAD.

12.5 2206LS2206LS00054245 - 5. UMHLANGA VIA REDHILL TO DURBAN CBD.

FROM: TANAGER WAY TO AN APPROVED TAXI RANK IN DURBAN INTO DURBAN, INTO TANAGER WAY, LEFT INTO LAGOON DRIVE, LEFT INTO NEWLANDS DRIVE , RIGHT INTO PARK DRIVE, LEFT INTO PROTLAND DRIVE , INTO HERALD, LEFT INTO CAMPBELL DRIVE, RIGHT INTO HERRWOOD DRIVE , INTO UMHLANGA ROCKS DRIVE , RIGHT INTO NORTHWAY , INTO BLACK BURN ROAD, LEFT INTO NORTH COAST ROAD, INTO UMGENI ROAD, RIGHT INTO LEOPOLD STREET , RIGHT INTO WARWICK AVENUE, INTO CENTENARY ROAD , TURN RIGHT AND PROCEED TO THE RANK ON CENTENARY

12.6 2206LS2206LS00054247 - 6. UMHLANGA VIA SOLDIERS WAY TO CENTENARY ROAD



LGKZNG13-2022-JUN

REGION: ALL

Application Number: APP0141671 1)

Applicant: F KHESWA 3) ID NO. 7702145466086

Association: NEWLANDS-WEST TAXI ASSOCIATION

Existing Licence Holder: SP VILAKAZI 5)

ID NO. 4909215661081

Type of application: NORMAL TRANSFER 7)

Vehicle Type: MINIBUS 9)

11) Region: GREATER NORTH

Gazette Number: LGKZNG13-2022-JUN 2)

Applicant Address: 4)

174 VICTORIA AND BARKMEN STREE 102 GABLE DURBAN 4001

Existing Licence Holder Address: 174 BRIARDALE DRIVE 6) NEWLANDS WEST

Operating Licence Number: LGKZN1403002941 8)

10) 1 X 15 (SEATED) + 0 (STANDING)

2206LA21004R00049138 - NEWLANDS WEST TO DURBAN METRO 12.1

FROM NEWLANDS WEST BS,INTO CASTLEHILL DRIVE, LEFT INTO HILLDALE DRIVE, RIGHT INTO BRIARDALE DRIVE, RIGHT INTO INANDA ROAD, RIGHT INTO THE N2,ALONG INTO THE N3,ALONG THE N3 INTO BEREA NORTH, INTO OLD DUTCH ROAD, INTO ALICE STREET, AND PROCEED TO RANK NO69 ON ALICE STREET.

12.2 2206LA21004B00049135 - NEWLANDS WEST TO DURBAN

2206L221004R00049135 - NEWLANDS WEST TO DURBAN FROM NEWLANDS WEST AREA INTO NEWLANDS WEST AREA INTO NEWLANDS WEST FROM NEWLANDS WEST WEST INTO METALANDS WEST DRIVE RIGHT INTO INANDA ROAD (M21)AND ALONG ANY OF THE FOLLOWING ROUTES: I. RIGHT INTO THE N2 LEFT INTO UMGENI ROAD, RIGHT INTO ALPINE ROAD INTO BRICKFIELD ROAD LEFT INTO RAMSAY AVENUE, INTO BEREA ROAD NORTH INTO OLD DUTCH ROAD INTO ALICE STREET AND PROCEED TO RANK NO.69 ON ALICE STREET OR ALONG ALICE STREET RIGHT INTO SOLDIERS WAY, RIGHT INTO PINE STREET, RIGHT INTO FIELD STREET AND PROCEED TO THE TAXI STOP ON FIELD STREET.

(RESTRICTED FROM PICKING UP ON FORWARD LEG BETWEEN ALPINE ROAD AND BRICKFIELD ROAD) (RE RESTRICTED FROM SETTING DOWN ON RETURN LEG BETWEEN ALPINE AND BRICKFIELD ROAD).

II. RIGHT INTO THE N2 LEFT INTO UMGENI ROAD (M19) OR ALONG INANDA ROAD, INTO SEA COW ROAD, RIGHT INTO NORTH COAST ROAD, INTO UMGENI ROAD, SOLDIERS WAY, RIGHT INTO PINE STREET, RIGHT INTO FIELD STREET, AND PROCEED TO THE TAXI STOP ON FIELD STREET OR PROCEED ALONG FIELD STREET, LEFT INTO QUEEN STREET, RIGHT INTO RUSSEL STREET, RIGHT INTO ALICE STREET AND PROCEED TO RANK NŒ9 ON ALICE STREET.

(RESTRICTED FROM PICKING UP ON FORWARD LEG ALONG UMGENI ROAD. RE RESTRICTED FROM SETTING DOWN ON RETURN LEG ALONG UMGENI

. ROAD). ON THE RETURN TRIP TO NEWLANDS WEST, NO PASSENGERS MAY BE SET DOWN UNTIL REACHING NEWLANDS WEST DRIVE OR BRIARDALE DRIVE.

12.3 2206LA21004R00049136 - DURBAN TO NEWLANDS.

FROM RANK NO.69 ALICE STREET, RIGHT INTO SOLDIERS WAY, RIGHT INTO LEOPOLD STREET, INTO CANONGATE ROAD, INTO THE **N**INTO THE N2,LEFT INTO THE M19 OFF RAMP, LEFT INTO INANDA ROAD, LEFT INTO NEWLANDS WEST DRIVE OR BRIARDALE DRIVE AND CONTINUE ALONG ANY OF THE NEWLANDS WEST ROUTE TO NEWLANDS/WESTRIDGE.

FROM THE TAXI STOP ON FIELD SREET, ALONG FIELD STREET, LEFT INTO LEOPOND STREET, INTO CANONGATE ROAD, INTO THE **M**INTO THE N2LEFT INTO THE M19 OFF RAMP LEFT INTO INANDA ROAD, LEFT INTO NEWLANDS WEST DRIVE OR BRIARDALE DRIVE AND CONTINUE ALONG ANY OF THE NEWLANDS WEST ROUTES TO NEWLANDS/WESTRIDGE.

FROM THE TAXI STOP ON FIELD STREET, ALONG FIELD STREET LEFT INTO LEOPOLD STREET, INTO CANONGATE ROAD, INTO **13**, INTO N2, LEFT INTO THE M19 OFF – RAMP, LEFT INTO INANDA ROAD, LEFT INTO NEWLANDS WEST DRIVE.

OR

BRIARDALE DRIVE AND CONTINUE ALONG ANY OF THE NEWLANDS WEST ROUTES TO NEWLANDS WEST /WESTRIDGE.

FROM THE TAXI STOP ON FIELD STREET, ALONG FIELD STREET INTO ALBERT STREET, INTO UMGENI ROAD INTO NORTH COAST ROAD [INTO UMGENI ROAD (M19), RIGHT INTO THE N2 OFF - RAMP

INTO NORTH COAST ROAD, RIGHT INTO SEA COW LAKE ROAD, INTO INANDA ROAD AND PROCEED AS IN (1.3).

12.4

2206LA21004R00049137 - NEWLANDS WEST TO DURBAN METRO
FROM NEWLANDS WEST (CASTLEHILL AREA/MILARINA DRIVE, VIA NEWLANDS WEST PARK REHABILITATION CENTRE(KHULULA HOUSING
PROJECT),INTO BRIARDALE DRIVE, ALONG BRIARDALE DRIVE, RIGHT INTO INANDA ROAD, RIGHT INTO THE NZ,INTO NS,INTO BEREA ROAD NORTH,
INTO OLD DUTCH ROAD, INTO ALICE STREET AND PROCEED TO RANK NO69 ON ALICE STREET.



LGKZNG13-2022-JUN

REGION: ALL

1) Application Number: APP0141676

3) Applicant: SJ MKHIZE ID NO. 7704025577081

Association: THUTHUKANIMATHULI TAXI ASSOCIATION

5) Existing Licence Holder: GZ MJWENI

ID NO. 7005165653082

2) Gazette Number: LGKZNG13-2022-JUN

4) Applicant Address: 346 UMKOMAAS 4170

6) Existing Licence Holder Address: P O BOX 40050 MAGABHENI

MAGABHENI UMKOMAAS KWA-ZULU NATAL 4260

8) Operating Licence Number: LGKZN1103001031

10) 1 X 15 (SEATED) + 0 (STANDING)

7) Type of application: NORMAL TRANSFER

9) Vehicle Type: MINIBUS 11) Region: NINGIZMU 1

12.1 2206SV2206LS00055022 - MAGABHENI TO DURBAN

FROM MAGABHENI TAXI RANK SIDIYA HIGHWAY TURN RIGHT PICK AND DROP IN THE TOWNSHIP TURN LEFT 1997 PICK AND DROP. TURN FIRST RIGHT P97 PICK AND DROP, TURN LEFT 1902 AT EMAKETHE EBOMVU, DROP ONLY. TURN LEFT 1578 DROP, TURN RIGHT N2 (128), LEFT M4 INKOSI ALBERT LUTHULI FREEWAY STRAIGHT TO BROOK STREET. RANK68. PROCEED WITH R102 DROP TO WINKLESPRUIT, TURN LEFT 1603, TURN RIGHT N2 FREEWAY, TURN M8 INKOSI ALBERT LUTHULI TO BROOK STREET RANK68. FROM P197, RIGHT TURN P578 DROP ONLY, TURN LEFT TO N2 (128), TURN LEFT M4 INKOSI ALBERT LUTHULI FREEWAY STRAIGHT TO BROOK STREET RANK68.

ALTERNATIVE ROUTE.

FROM MAGABHENI TAXI RANK RIGHT SIDIYA HIGHWAY PICK AND DROP, TURN RIGHT 1997 PICK AND DROP, TURN LEFT 1300 TO IFRACOM RAILWAY STATION, TURN LEFT 1612 DROP TURN, LEFT 197 DROP, TURN RIGHT 1919 PICK AND DROP, RIGHT 1578 OR 8603 DROP LEFT 12 FREEWAY, TURN RIGHT ADAMS ROAD AMANZIMTOTI, TURN RIGHT 1610 KINGSWAY ROAD, TURN AROUND AT AMANZIMTOTII RAILWAY STATION, PROCEED WITH 1612 /KINGSWAYO, ROAD STRAIGHT TO PROSPECTON ROAD BECOMING 16102, TURN LEFT OLD MAIN ROAD, RIGHT INWABI ROAD, LEFT THOMAS LANE-ISIPHINGO RANK, BACK TO N2 NORTHBOUND, TURN LEFT TO MY INKOSI ALBERT LUTHUL, LEFT HIMALAYAS ROAD DROP OUT ONLY, TURN RIGHT SOUTH RIGHT COAST ROAD, TURN LEFT 17, RIGHT MS/SARNIN ROAD BECOMING UMBILO ROAD, TURN RIGHT GALE STREET, TURN RIGHT BEREA ROAD, STRAIGHT TO WEST STREET, LEFT BROOK STREET RANK68.

12.2 2206SV2209WC00055023 - MAGABHENI TO ISIPINGO

THE ROUTES ARE SAME AS TO DURBAN BUT ISIPHINGO IS THE DESTINATION. ON NONTHBOUND, TURN LEFT JOYNER ROAD BECOMING JEFFELS ROAD, LEFT JEFFELS ROAD, RIGHT OLD MAIN ROAD, LEFT INWABI ROAD, LEFT THOMAS LANE TO THE RANK. OR NORTHBOUND, RURN RIGHT JOYNER ROAD, TURN LEFT PROSPECTION ROAD BECOMING R102, TURN LEFT OLD MAIN ROAD, TURN RIGHT INWABI ROAD, ROAD, TURN LEFT THOMAS LANE TO THE RANK AND RETURN ALONG THE SAME ROUTE

12.3 2206SV2206SW00055024 - MAGABHENI TO UMKOMAAS

FROM MAGABHENI TAXI RANK, TURN LEFT SIDIYA HIGHWAY, TURN RIGHT #97, TURN LEFT P541, TURN LEFT PP78 SHERPSTONE ROAD AND MACLEAN ROAD, RANK AT UMKOMAAS RAILWAY STATION AND RETURN ON THE SAME ROUTE. 5)

11)



GAZETTE

LGKZNG13-2022-JUN

REGION: ALL

Gazette Number: LGKZNG13-2022-JUN

Application Number: APP0141681 1)

Applicant: MT HLONGWANE 3) ID NO. 5608205745081

ID NO. NOT APPLICABLE

Association: UMZINTO TAXI OWNERS ASSOCIATION

Applicant Address: 4)

PO BOX 10799 UMZINTO

4200

2)

8)

Existing Licence Holder Address: NOT APPLICABLE 6)

Type of application: NEW OPERATING LICENCE

Existing Licence Holder: NOT APPLICABLE

Vehicle Type: MINIBUS

Operating Licence Number: LGKZN1003000742

1 X 15 (SEATED) + 0 (STANDING) 10)

Region: UGU-OGWINI

2209WC2206LS00053657 - UMZINTO TO SCOTTBURGH & RETURN

DEPART FROM UMZINTO TAXI RANK, TURN LEFT INTO UMZINTO OLD MAIN ROAD, TURN LEFT INTO UMZINTO PARK RYNIE ROAD, DROP OFF AND PICK DEPART FROM UMZINTO TAXI RANK, TURN LEFT INTO UMZINTO OLD MAIN ROAD, TURN LEFT INTO UMZINTO PARK RYNIE ROAD, DROP OFF AND PICK UP AT UMZINTO SECONDARY SCHOOL POINT, TURN LEFT INTO COURT ROAD DROP OFF AND PICK UP AT OK FOOD MARKET PROCEED AND TURN LEFT INTO R612 DROP OFF AND PICK UP AT UMZINTO PRISON, PROCEED ALONG R612 PICK UP AND DROP OFF AT KWAMELHLOENTOMBI POINT, PROCEED PICK UP AND DROP OFF AT KWA SMITH TURN OFF, PROCEED ALONG R612, PICK UP AND DROP OFF AT FUNY ROAD (PARK HILL GARAGE) PROCEED ALONG THE SAME ROAD PICK UP AND DROP OFF AT HOME AFFAIRS TURN OFF, DROP OFF AND PICK UP AND DROP OFF AT HOME AFFAIRS TURN OFF, DROP OFF AND PICK UP AND DROP OFF AND PICK UP AT CAPÉ ERICA AND TOTAL GARAGE POINT, DROP OFF AND PICK UP AT CAPÉ ERICA STREET PARK RYNIE TURN LEFT INTO MAS STREET, BACK HOAD, DROP OFF AND PICK UP AT CONVENT ROAD TURN OFF, PROCEED ALONG FIRST STREET PARK RYNIE TURN LEFT INTO MAS STREET, BACK HOAD, DROP OFF AND PICK UP AT THE PILLAY MARKET, PROCEED ALONG MAIN STREET AT THE INTERSECTION TURN RIGHT INTO F02 DROP OFF AND PICK UP AT MONTANA POINT, PROCEED ALONG R02 DROP OFF AT SCOTTBURGH MALLTURN OFF, DROP OFF AND PICK UP AT GJ CROOKES HOSPITAL, PROCEED ON THE SAME ROAD INTO SCOTTBURGH TAXI RANK.

2209WC2209WC00053651 - 4. UMZINTO TO MALANGENI AREA (FORWARD JOURNEY) 12.2

DEPART FROM THE UMZINTO TAXI RANK, TURN LEFT INTO THE UMZINTO OLD MAIN ROAD, DROP OFF AND PICK UP PASSENGERS AT STANDARD AND FIRST NATIONAL BANKS, TURN LEFT INTO ESPERANZA SEZELA ROAD, DROP AND PICK UP PASSENGERS AT UMZINTO STATION, PROCEED ALONG THI SAME ROAD, DROP AND PICK UP PASSENGERS AT DIRIT STORE, PROCEED ALONG THE SAME ROAD, DROP AND PICK UP PASSENGERS AT DIRIT STORE, PROCEED ALONG THE SAME ROAD, DROP AND PICK UP PASSENGERS AT BINTERSECTION (PLANGWENI), PROCEED ALONG THE SAME ROAD, DROP AND PICK UP PASSENGERS AT BENEVA INTERSECTION, DROP AND PICK UP PASSENGERS AT AMAHLUBI STORE (KWAHLANTI), DROP OFF AND PICK UP PASSENGERS AT BENEVA INTERSECTION, DROP AND PICK UP PASSENGERS AT MAHALUBI STORE (KWAHLANTI), DROP OFF AND PICK UP PASSENGERS AT KWAJIJI INTERSECTION, DROP AND PICK UP PASSENGERS AT MAHALUBI STORE (KWAHLANTI), DROP OFF AND PICK UP PASSENGERS AT KWAJIJI INTERSECTION, DROP AND PICK UP PASSENGERS AT SHABALLA POINT, PROCEED DALONG THE SAME ROAD, DROP AND PICK UP PASSENGERS AT SHABALLA POINT, PROCEED DALONG THE SAME ROAD, DROP AND PICK UP PASSENGERS AT SHABALLA POINT, PROCEED DALONG THE SAME ROAD, DROP AND PICK UP AT KWASHANGE LOADING ZONE, PROCEED ALONG ROAD, DROP OFF AND PICK UP AT KWASHANGE LOADING ZONE, PROCEED ALONG DIS ROAD, DROP OFF AND PICK UP AT KWASHANGE LOADING ZONE, PROCEED ALONG DIS ROAD, DROP OFF AND PICK UP AT KWASHANGE LOADING ZONE, PROCEED ALONG DIS ROAD, DROP OFF AND PICK UP AT KWASHANGE LOADING ZONE, PROCEED ALONG DIS ROAD, DROP OFF AND PICK UP AT KWASHANGE LOADING ZONE, PROCEED ALONG DIS ROAD, DROP OFF AND PICK UP AT KWASHANGE LOADING ZONE, PROCEED ALONG DIS ROAD, DROP OFF AND PICK UP AT KWASHANGE LOADING ZONE, PROCEED ALONG DIS ROAD, DROP OFF AND PICK UP AT KWASHANGE ROAD, DROP OFF AND PICK UP AT KWASHANGE ROAD, DROP OFF AND PICK UP AT KWASHANGE ROAD, PROCEED ALONG THE SAME ROAD, DROP OFF AND PICK UP AT KWASHANGE ROAD, PROCEED ALONG THE SAME ROAD, DROP OFF AND PICK UP AT KWASHANGE ROAD, DROP OFF AND PICK UP AT STANDAND ROAD LOAD THE SECTION, TURN LEFT INTO ESPERANZA SEZELA ROAD IN

12.3 2209WC22067A10053656 - 9 LIMZINTO TO PORT SHEPSTONE

> FROM UMZINTO TAXI RANK, TURN LEFT INTO OLD MAIN ROAD, TURN LEFT INTO ESPERANZA TO SEZELA ROAD, TURN RIGHT TO (12) SOUTH BOUNDARY, TURN LEFT INTO R102, DROP OFF ONLY AT HIBBERDENE ALONG R102, DROP OFF ONLY, AT THE INTERSECTION OF R102 PAIRVIEW MISSION UMZUMBE ROAD, DROP OFF MELVILLE ROAD INTERSECTION AND R102, DROP OFF MELVILLE ROAD INTERSECTION AND R102, DROP OFF ONLY AT SOUTH PORT, TURN OFF ALONG R02, DROP OFF ONLY AT THE SEA PARK ALONG R02, TURN RIGHT INTO AKIEN STREET, TURN LEFT INTO NELSON MANDELA DRIVE, TURN RIGHT INTO RYDER ROAD, PROCEED INTO THE RANK, OFFLOAD AND PICK UP

RETURN JOURNEY.

FROM PORT SHEPSTONE TAXI RANK, INTO RYDER ROAD, TURN LEFT INTO SHEPSTONE STREET, TURN RIGHT INTO REYNOLD STREET, TURN RIGHT INTO COLLEY STREET, TURN LEFT INTO BAZLEY STREET, LEFT AGAIN INTO ROZ, TURN RIGHT AGAIN IN 10° FREEWAY NORTH BOUNDARY, TURN LEFT INTO ESPERANZA SEZELA RAD ROZ, DROP OFF AT KWA NYUSWA AT SHABALALA, DROP OFF AT GLIBHENI DROP OFF AT KWANJIJI JUNCTION, TURN RIGHT INTO UMZINTO OLD MAIN ROAD, TURN RIGHT INTO UMZINTO OLD MAIN ROAD, TURN RIGHT INTO UMZINTO TAXI RANK AND OFF LOAD PASSENGERS.

12.4 2209WC21004R00053648 - UMZINTO TO DURBAN

> DEPART FROM UMZINTO TAXI RANK, TURN LEFT INTO UMZINTO OLD MAIN ROAD, TURN LEFT INTO PARK RYNIE- UMZINTO ROAD, TURN LEFT INTO DEPART FROM UMZINTO TAXI RANK, TURN LEFT INTO UMZINTO OLD MAIN ROAD, TURN LEFT INTO PARK RYNIE. UMZINTO ROAD, TURN LEFT INTO R6129 (PARK RYNIE IXOPO ROAD), TURN LEFT INTO TAXI, THEN INTO N2 FREEWAY NORTH BOUND, TURN LEFT INTO JOYNER ROAD, TURN RIGHT INTO DEFFELS ROAD, DROP OFF POINT AT THE INTERSECTION OF PROSPECTION ROAD, TURN RIGHT INTO OLD SOUTH COAST ROAD, TURN LEFT INTO PRINCE MCWAYIZENI DRICE, DROP OFF POINT EZIMBUZINI TAXI RANK, PROCEED ALONG PRINCE MCWAYIZENI DRIVE, TURN RIGHT INTO MANGOSUTHU HIGHWAY, DROP OFF POINT AT THE UMLAZI TEHUIS HOTEL ENTRANCE, PROCEED ALONG SOUTH COAST ROAD, DROP OFF POINT AT S.J.SMITH HOSTEL ENTRANCE, PROCEED ALONG SOUTH COAST ROAD, DROP OFF POINT AT COAST ROAD, THEN TURN LEFT INTO EDWIN SWALES VC DRIVE, PROCEED TO UMBILO ROAD DROP OFF POINT AT KING EDWARD ENTRANCE, PROCEED ALONG UMBILO ROAD THEN TURN RIGHT INTO GALE STREET, TURN LEFT INTO WARWICK AVENUE, TURN RIGHT INTO THE RANK NO2900-293 AND OFFLOAD PASSENGERS.

(RETURN JOURNEY)

DEPART FROM THE TAXI RANK290-293 WARWICK AVENUE, DURBAN, TURN LEFT INTO WEST STREET, TURN RIGHT INTO PARK STREET AT THE INTERSECTION WITH SMITH STREET, TURN RIGHT INTO SOUTHERN FREEWAY (M#), LEFT INTO THE N2 SOUTH BOUND, PROCEED STRAIGHT, TURN LEFT INTO THE RIO, TURN RIGHT INTO RIZE, DROP OFF POINT AT THE GJ CROOKES HOSPITAL ENTRANCE, PROCEED ALONG THE RO2, TURN RIGHT INTO R612, DROP OFF AND PICK UP AT UMZINTO PRISON ENTRANCE, TURN RIGHT INTO PARK RYNIE UMZINTO ROAD, TURN RIGHT INTO UMZINTO OLD MAIN ROAD, TURN RIGHT INTO UMZINTO TAXI RANK AND OFF LOAD THE PASSENGERS.



LGKZNG13-2022-JUN

REGION: ALL

12.5

2209WC2209WC00053652 - UMZINTO TO KELSO
DEPART FROM UMZINTO TAXI RANK, TURN LEFT UMZINTO OLD MAIN ROAD, TURN LEFT INTO ESPERANZA SEZELA ROAD PROCEED, TURN LEFT INTO
D13 ROAD, PROCEED, TURN LEFT INTO R102, DROP OFF AND PICK UP AT SELBOURNE HOTEL GOLF CLUB, DROP AND PICK UP AT UMDONI PARK
ENTRANCE, PROCEED AT TEA GARDEN, DROP OFF AND PICK UP AT THES NURSERY TURN OFF, PROCEED ALONG 102, DROP OFF AND PICK UP AT THE STATION, PROCEED ALONG THE
KELSO CLINIC SHELTER, PROCEED AND TURN RIGHT INTO KELSO STATION ROAD, DROP OFF AND PICK UP AT THE STATION, PROCEED ALONG THE
SAME ROAD AT HAPPY WANDERERS CARAVAN PARK CIRCLE, DROP OFF AND PICK UP PASSENGERS, TURN BACK ALONG STATION ROAD, TURN RIGH
INTO R102, DROP OFF AND PICK UP AT BRAMMS FARM, TURN OFF, PROCEED ALONG 102, DROP OFF AND PICK UP AT HELENGT, PROCEED DEPART OFF AND PICK UP AT HELENGT, PROCEED DEPART OF AND PICK UP AT HELENGT, PROCEED STRAIGHT TO PARK RYNIE
STATION DROP OFF AND PICK UP PASSENGERS STATION, DROP OFF AND PICK UP PASSENGERS

RETURN JOURNEY)

DEPART FROM PARK RYNIE STATION, TURN LEFT INTO 1812, DROP OFF AND PICK UP PASSENGERS, AT PARK RYNIE SERVICE STATION, TURN LEFT DEPART FROM PARK RYNIE STATION, TORN LEFT INTO 1612, DROP OFF AND PICK UP PASSENGERS, AT PARK RYNIE SERVICE STATION, TORN LEFT INTO 1612, DROP OFF AND PICK UP PASSENGERS AT KELSO INTO 1612, DROP OFF AND PICK UP PASSENGERS AT KELSO STATION ROAD, TURN OFF PROCEED ALONG RIO2, DROP OFF AND PICK UP PASSENGERS AT THE CLINIC SHELTER, DROP OFF AND PICK UP PASSENGERS AT PENNINGTON TEA GARDENS, TURN OFF, PROCEED, TURN RIGHT INTO D3 ROAD, DROP OFF AND PICK UP PASSENGERS AT NKOMBO POINT, PROCEED ALONG D13 ROAD, AT INTERSECTION, TURN RIGHT INTO SEZELA ESPERANZA ROAD, TURN RIGHT AGAIN INTO OLD MAIN ROAD UMZINTO AND TURN RIGHT INTO UMZINTO TAXI RANK



LGKZNG13-2022-JUN

REGION: ALL

Gazette Number: LGKZNG13-2022-JUN

Existing Licence Holder Address:

1 X 13 (SEATED) + 0 (STANDING)

174 VICTORIA AND EMBARKMEN STREET 102 GABLE

Operating Licence Number: LGKZN1403002943

Applicant Address:

ISIPINGO HILLS

DURBAN 4001

Application Number: APP0141688 1)

Applicant: F KHESWA 3) ID NO. 7702145466086

Association: NEWLANDS-WEST TAXI ASSOCIATION

Existing Licence Holder: SE LANGA 5) ID NO. 9708285207089

Type of application: NORMAL TRANSFER 7)

Vehicle Type: MINIBUS 9) 11) Region: GREATER NORTH

12.1

2206LA21004R00049138 - NEWLANDS WEST TO DURBAN METRO
FROM NEWLANDS WEST B5,INTO CASTLEHILL DRIVE, LEFT INTO HILLDALE DRIVE, RIGHT INTO BRIARDALE DRIVE, RIGHT INTO INANDA ROAD, RIGHT
INTO THE N2,ALONG INTO THE N3,ALONG THE N3 INTO BEREA NORTH, INTO OLD DUTCH ROAD, INTO ALICE STREET, AND PROCEED TO RANK NO69 ON ALICE STREET.

2)

4)

6)

8)

10)

12.2 2206LA21004R00049135 - NEWLANDS WEST TO DURBAN

2206L221004R00049135 - NEWLANDS WEST TO DURBAN FROM NEWLANDS WEST AREA INTO NEWLANDS WEST AREA INTO NEWLANDS WEST FROM NEWLANDS WEST WEST INTO METALANDS WEST DRIVE RIGHT INTO INANDA ROAD (M21)AND ALONG ANY OF THE FOLLOWING ROUTES: I. RIGHT INTO THE N2 LEFT INTO UMGENI ROAD, RIGHT INTO ALPINE ROAD INTO BRICKFIELD ROAD LEFT INTO RAMSAY AVENUE, INTO BEREA ROAD NORTH INTO OLD DUTCH ROAD INTO ALICE STREET AND PROCEED TO RANK NO.69 ON ALICE STREET OR ALONG ALICE STREET RIGHT INTO SOLDIERS WAY, RIGHT INTO PINE STREET, RIGHT INTO FIELD STREET AND PROCEED TO THE TAXI STOP ON FIELD STREET.

(RESTRICTED FROM PICKING UP ON FORWARD LEG BETWEEN ALPINE ROAD AND BRICKFIELD ROAD) (RE RESTRICTED FROM SETTING DOWN ON RETURN LEG BETWEEN ALPINE AND BRICKFIELD ROAD).

II. RIGHT INTO THE N2 LEFT INTO UMGENI ROAD (M19) OR ALONG INANDA ROAD, INTO SEA COW ROAD, RIGHT INTO NORTH COAST ROAD, INTO UMGENI ROAD, SOLDIERS WAY, RIGHT INTO PINE STREET, RIGHT INTO FIELD STREET, AND PROCEED TO THE TAXI STOP ON FIELD STREET OR PROCEED ALONG FIELD STREET, LEFT INTO QUEEN STREET, RIGHT INTO RUSSEL STREET, RIGHT INTO ALICE STREET AND PROCEED TO RANK NŒ9 ON ALICE STREET.

(RESTRICTED FROM PICKING UP ON FORWARD LEG ALONG UMGENI ROAD. RE RESTRICTED FROM SETTING DOWN ON RETURN LEG ALONG UMGENI

. ROAD). ON THE RETURN TRIP TO NEWLANDS WEST, NO PASSENGERS MAY BE SET DOWN UNTIL REACHING NEWLANDS WEST DRIVE OR BRIARDALE DRIVE.

12.3 2206LA21004R00049136 - DURBAN TO NEWLANDS.

FROM RANK NO.69 ALICE STREET, RIGHT INTO SOLDIERS WAY, RIGHT INTO LEOPOLD STREET, INTO CANONGATE ROAD, INTO THE **N**INTO THE N2,LEFT INTO THE M19 OFF RAMP, LEFT INTO INANDA ROAD, LEFT INTO NEWLANDS WEST DRIVE OR BRIARDALE DRIVE AND CONTINUE ALONG ANY OF THE NEWLANDS WEST ROUTE TO NEWLANDS/WESTRIDGE.

FROM THE TAXI STOP ON FIELD SREET, ALONG FIELD STREET, LEFT INTO LEOPOND STREET, INTO CANONGATE ROAD, INTO THE **M**INTO THE N2LEFT INTO THE M19 OFF RAMP LEFT INTO INANDA ROAD, LEFT INTO NEWLANDS WEST DRIVE OR BRIARDALE DRIVE AND CONTINUE ALONG ANY OF THE NEWLANDS WEST ROUTES TO NEWLANDS/WESTRIDGE.

FROM THE TAXI STOP ON FIELD STREET, ALONG FIELD STREET LEFT INTO LEOPOLD STREET, INTO CANONGATE ROAD, INTO **13**, INTO N2, LEFT INTO THE M19 OFF – RAMP, LEFT INTO INANDA ROAD, LEFT INTO NEWLANDS WEST DRIVE.

OR

BRIARDALE DRIVE AND CONTINUE ALONG ANY OF THE NEWLANDS WEST ROUTES TO NEWLANDS WEST /WESTRIDGE.

FROM THE TAXI STOP ON FIELD STREET, ALONG FIELD STREET INTO ALBERT STREET, INTO UMGENI ROAD INTO NORTH COAST ROAD [INTO UMGENI ROAD (M19), RIGHT INTO THE N2 OFF - RAMP

INTO NORTH COAST ROAD, RIGHT INTO SEA COW LAKE ROAD, INTO INANDA ROAD AND PROCEED AS IN (1.3).

12.4

2206LA21004R00049137 - NEWLANDS WEST TO DURBAN METRO
FROM NEWLANDS WEST (CASTLEHILL AREA/MILARINA DRIVE, VIA NEWLANDS WEST PARK REHABILITATION CENTRE(KHULULA HOUSING
PROJECT),INTO BRIARDALE DRIVE, ALONG BRIARDALE DRIVE, RIGHT INTO INANDA ROAD, RIGHT INTO THE NZ,INTO NS,INTO BEREA ROAD NORTH,
INTO OLD DUTCH ROAD, INTO ALICE STREET AND PROCEED TO RANK NO69 ON ALICE STREET.



LGKZNG13-2022-JUN

REGION: ALL

1)	Applica	tion Numbe	er: APP0141692
----	---------	------------	----------------

Applicant: T C SHANGE 3) ID NO 6607285541088

5)

12.2

Association: EDENDALE ESIGODINI TAXI ASSOCIATION

Gazette Number: LGKZNG13-2022-JUN 2)

Applicant Address: 4) 35 GAVIN ROAD RIDGEPARK, PMBURG

3201

Existing Licence Holder Address: NOT APPLICABLE 6)

7) Type of application: NEW OPERATING LICENCE

Existing Licence Holder: NOT APPLICABLE

Vehicle Type: MINIBUS TAXI 9)

ID NO. NOT APPLICABLE

8) Operating Licence Number: LGKZN0403001633 10) 1 X 9-16 (SEATED) + 0 (STANDING)

Region: UMGUNGUNDLOVU 11)

2202GR2100H300049114 - ESIGODINI TO PIETERMARITZBURG 12.1

ESIGODINI ROUTE

LEGIODINI HOUT TERMINUS THROUGH GEORGETOWN ROAD 6 TO MUNICIPAL ROAD 7 INTO EDENDALE ROAD RIGHT INTO LONGMARKET STREET LEFT INTO RETILEF STREET TO DESTINATION AT RETEIF STREET TERMINAL. FROM DESTINATION ALONG PIETERMARIZ STREET LEFT INTO WEST STREET RIGHT INTO LOOP STREET LEFT INTO EDENDALE ROAD TO MUNICIPAL ROAD 7 THROUGH GEORGETOWN ROAD 6 TO ESIGODENI TERMINUS.

22069B2100H300049115 - EDENDALE TO PIETERMARITZBURG

EDENDALE ROUTE

FROM GEORGETOWN LIBRARY TERMINUS THROUGH GEORGETOWN ROAD 6 TO MUNICIPAL ROAD 7 TO EDENDALE ROAD. RIGHT INTO LONGMARKET STREET LEFT AT RETIEF STREET LEFT AT PIETERMARITZ STREET TO DESTINATION AT ASMALLS CAR PARK SITE OFF PIETERMARITZ STREET. FROM DESTINATION ALONG PIETERMARITZ STREET LEFT INTO WEST STREET. RIGHT INTO LOOP STREET LEFT INTO EDENDALE TO MUNICIPAL ROAD? THROUGH GEORGETOWN ROAD 6 TO ORIGIN AT GEORGETOWN LIBRARY TERMINUS.

12.3 2206952100H300049117 - EDENDALE TO PIETERMARITZBURG

ENRIAZATSHE ROUTE
FROM TERMINUS AT ENHLAZATSHE THROUGH GEORGETOWN ROADS TO MUNICIPAL ROAD 7 LEFT INTO EDENDALE ROAD RIGHT AT LONGMARKET
STREET LEFT AT RETIEF STREET LEFT AT PIETERMARITZ STREET TO DESTINATION POINT AT ASMALLS CAR PARK OFF PIETERMARITZ STREET. FROM
DESTINATION ALONG PIETERMARITZ STREET LEFT INTO WEST STREET RIGHT AT LOOP STREET LEFT AT EDENDALE ROAD TO MUNICIPAL ROAD THROUGH GEORGETOWN ROAD 5 TO ENHLAZATSHE TERMINUS.

22069B22069B00049513 - CHARTER SERVICE 12.4

FROM EDENDALE TAXI RANK TO POINTS WITHIN THE PROVINCE OF KWAZULU-NATAL ONLY. NO PICKING UP OR SETTING DOWN OF PASSENGERS EN

2206952100H300049113 - SMERO TO PIETERMARITZBURG

SMERO ROUTE

SMERO TERMINUS AT WATERWORKS THROUGH GEORGETOWN ROADS,9, 8, 6 TURN RIGHT TO MUNICIPAL ROAD7 TO EDENDALE ROAD RIGHT AT LONGMARKET STREET LEFT AT RETIEF STREET LEFT AT PIETERMARITZ STREET TO DESTINATION AT ASMAL'S CAR PARK OFF PIETERMARITZ STREET FROM DESTINATION ALONG PIETERMARITZ STREET FROM DESTINATION ALONG PIETERMARITZ STREET FLEFT HITO WEST STREET RIGHT AT LOOP STREET LEFT INTO EDENDALE ROAD TO MUNICIPAL ROAD7 GEORGETOWN ROADS 6, 8, & 9 TO SMERO TERMINUS AT WATERWORKS.



LGKZNG13-2022-JUN REGION: ALL

1)	Application Number: APP0141696	2)	Gazette Number: LGKZNG13-2022-JUN	
3)	Applicant: JI MLAMBO ID NO. 6302095419085	4)	Applicant Address: P.O BOX 50632	
	Association: OSIZWENI UTRECHT B.TAXI ASSOCIATION		OSIZWENI	
			2952	
5)	Existing Licence Holder: NOT APPLICABLE ID NO. NOT APPLICABLE	6)	Existing Licence Holder Address: NOT APPLICABLE	
	12 HOLLIO 1711 210/1522			
- \	Type of application: NEW OPERATING LICENCE	۵)	Operating Licence Number: LGKZN0103000700	
7) 9)	Vehicle Type: MINIBUS	8) 10)	1 X 15 (SEATED) + 0 (STANDING)	
11)	Region: AMAJUBA	10)	TX 13 (OLATED) + 0 (OTANDING)	
12.1	2100F521005B10047394 - NEWCASTLE TO NONGOMA			
12.1		T. 1. 1. 1.	IGUT MD400 DIGUT D041 FET D00 ONTO D00 DIGUT INTO D040 TO	
	FROM NEWCASTLE TAXI RANK, LEFT KIRKLAND, RIGHT ALLEN STREET, LEF NONGOMA TAXI RANK AND RETURN.	·INII, H	IGHT MH483, RIGHT R34 LEFT R33 ONTO R69 RIGHT INTO R618 TO	
12.2	2100F52100NE10047395 - NEWCASTLE TO EMPANGENI			
	FROM NEWCASTLE TAXI RANK TURN LEFT INTO KIRKLAND STREET, TURN I TURN RIGHT INTO R34, INTO THE TAXI RANK IN EMPANGENI AND RETURN.	RIGHT II	NTO ALLEN STREET, TURN LEFT INTO N1, TURN RIGHT INTO MR483,	
12.3	2100F52100GN10047396 - NEWCASTLE TO NQUTHU			
	FROM NEWCASTLE TAXI RANK LEFT KIRKLAND RIGHT ALLEN STREET LEFT AND RETURN.	Nt 1 RIG	HT MR483 RIGHT R34 ONTO NKANDE ROAD TO NQUTHU TAXI RANK	
12.4	2100F52100M110047397 - NEWCASTLE TO DUMBE			
	FROM NEWCASTLE TAXI RANK, LEFT KIRKLAND RIGHT ALLEN LEFT Ni 1 LEF PAUL PIETERSBURG AND RETURN.	FROM NEWCASTLE TAXI RANK, LEFT KIRKLAND RIGHT ALLEN LEFT N11 LEFT MR483 RIGHT R34 LEFT R33 RIGHT DUMBE TAXI RANK IN		
12.5	2100F521004R10047398 - NEWCASTLE TO VRYHEID			
	FROM NEWCASTLE TAXI RANK, LEFT INTO KIRKLAND RIGHT ALLEN STREET LEFT MR483 RIGHT R34 LEFT R33 LEFT TO R33 VRYHEID TAXI RANK AND RETURN.			
12.6	2100F52100H310047399 - NEWCASTLE TO DURBAN			
	FROM NEWCASTLE TAXI RANK, LEFT KIRKLAND, RIGHT ALLEN STREET, RIGHT N.1, LEFT N3, LEFT INTO ALICE STREET LEFT INTO ALBERT STREET			
12.7	RIGHT TO UMGENI ROAD DURBAN TAXI RANK AND RETURN. 2202BQ2207BP10189241 - NEWCASTLE TO DUNDEE			
	FROM NEWCASTLE TAXI BANK LEET KIRKLAND RIGHT ALLEN STREET. RIG	HT M1	LEET B621 LEET B68 TO DUINDEE TAXI BANK AND RETURN	
12.8	FROM NEWCASTLE TAXI RANK, LEFT KIRKLAND, RIGHT ALLEN STREET, RIGHT N1, LEFT R621 LEFT R68 TO DUNDEE TAXI RANK AND RETURN 2100F521003Q10047401 - NEWCASTLE TO DUNDEE			
12.9	FROM NEWCASTLE TAXI RANK, LEFT KIRKLAND RIGHT ALLEN STREET RIGHT Ni1 LEFT R621 LEFT R68 TO DUNDEE TAXI RANK AND RETURN. 2100F521003Q10047402 - UTRECHT TO NEWCASTLE			
	FROM UTRECHT TAXI RANK INTO R34, INTO MR483, INTO N11, INTO ALLEN S	TREET,	RIGHT INTO VOORTREKKER STREET TO TERMINAS STREET TAXI	
12.10	RANK IN NEWCASTLE. 2202BS2100F600047408 - OSIZWENI TAXI RANK TO UTRECHT TAXI RANK			
-20		CUT TA	VI DANIZ AND DETLIDA	
12.11	FROM OSIZWENI TAXI RANK, RIGHT INTO MR483, LEFT R34, RIGHT TO UTRECHT TAXI RANK AND RETURN. 2100F62100F500047411 - MEMEZANI STORE TO NEWCASTLE (TERMINUS STREET TAXI RANK)			
1.2.11	· ·		,	
	FROM MEMEZANI STORE, JOHNSTONE FARM, TURN RIGHT INTO MR483, TURN RIGHT INTO ALBERT WESSELS STREET, RIGHT INTO HARDWICK STREET, LEFT INTO HARDING STREET, RIGHT INTO ALLEN STREET, LEFT INTO KIRKLAND STREET, RIGHT INTO VOORTREKKER STREET, RIGHT INTO TERMINUS STREET TAXI RANK NEWCASTLE AND RETURN.			
12.12	2202BS2100F600047418 - OSIZWENI TOP RANK P209 TO KWA-MDAKANE TAX	I RANK		
	FROM OSIZWENI TOP RANK P209 ROAD TO KWA-MDAKANE TAXI RANK AND	RETUR	N	
12.13	2100F57100LX10047419 - OSIZWENI TO MADADENI			
	FROM OSIZWENI TOWNSHIP ALL UNITS TO MADADENI TOWNSHIP ALL SECT	IONS A	ND RETURN.	
12.14	2100F521004P10047400 - NEWCASTLE TO PIETERMARITZBURG			
	FROM NEWCASTLE TAXI RANK, LEFT KIRKLAND, RIGHT ALLEN STREET, RIGHT N 1, LEFT INTO N3 RIGHT INTO CHURCH STREET TO PIETERMARITZBURG TAXI RANK AND RETURN.			



LGKZNG13-2022-JUN

REGION: ALL

Gazette Number: LGKZNG13-2022-JUN

Application Number: APP0141706 1)

Applicant: NJ LUTHULI 3) ID NO. 6311190323084

Association: MTWALUME TAXI ASSOCIATION

Existing Licence Holder: LV LUTHULI 5)

ID NO. 7505115431083

Type of application: DECEASED TRANSFER AND NEW OPERATING LICENCE AND CONVERSION

Vehicle Type: MINIBUS TAXI 9)

Region: UGU-OGWINI 11)

Existing Licence Holder Address: P.O BOX 1068 HIBBERDENE

Applicant Address:

P O BOX 1068 HIBBERDENE

4220

4220

Operating Licence Number: 1358283 8)

1 X 9-16 (SEATED) + 0 (STANDING) 10)

22064C21004R10049099 - MTWALUME TO DURBAN METRO 12.1

FROM MTWALUME TAXI RANK, TURTON, ALONG ISIPOFU ROAD UP TO THE N2 ALONG THE N2, INTO M4 (ALBERT LUTHULI FREEWAY), LEFT INTO MOORE ROAD OFF-RAMP, RIGHT INTO WARWICK AVENUE, LEFT INTO ETNA LANE AND PROCEED TO AN APPROVED TAXI RANK AT THE CORNER OF CANONGATE ROAD AND WARWICK AVENUE AND RETURN AS PERI.1.

2)

4)

6)

FROM AN APPROVED TAXI RANK AT THE CORNER OF WARWICK AVENUE AND CAONGATE ROAD, LEFT INTO WARWICK AVENUE, RIGHT INTO ALICE STREET, RIGHT INTO MARKET ROAD, LEFT INTO MOORE ROAD, INTO M4 (ALBERT LUTHULI FREEWAY) ALONG THE M4, INTO THE M2 AND PROCEED AS DESCRIBED IN 1, TO THE MTWALUME TAXI RANK.

12.2 22064C2100HE00049100 - MTWALUME TO PORT SHEPSTONE

FROM MTWALUME TAXI RANK, ALONG ISIPOFU ROAD TO OLD MAIN ROAD (PORT SHEPSTONE AND HIBBERDENE) LEFT INTO HIBBERDENE SPAR TAXI RANK (DROP AND PICK UP) LEFT INTO PORT SHEPSTONE OLD MAIN ROAD, TURN RIGHT INTO BAISLY STREET, RIGHT INTO CONNOR STREET, LEFT INTO REVNOLD STREET, LEFT INTO NELSON MANDELA AVENUE, RIGHT INTO PORT SHEPSTONE TAXI RANK.

OR

ALONG MAIN ROAD, RIGHT INTO ANGLICAN CHURCH ROAD, LEFT INTO NELSON MANDELA AVENUE, RIGHT INTO PORT SHEPSTONE TAXI RANK.

ALONG MARBURGH ROAD INTO INDUSTRIAL AREA, DROP AND PICK AND RETURN INTO PORT SHEPSTONE TAXI RANK ALONG THE SAME ROUTE.

ALONG NELSON MANDELA AVENUE RIGHT INTO REYNOLD STREET. LEFT INTO ACKEN STREET LEFT INTO DURBAN OLD MAIN ROAD TO HIBBERDENE AND INTO ISIPOFU OLD MAIN ROAD TO UMZUMBE MAGESTERIAL DÍSTRICT COURT AT TURTON INTO MTWALUME TAXI RANK.

CEFT INTO ISIPOFU ROAD TO MABHELENI SHAYA MOYA TAXI RANK, DROP AND PICK UP, AND RETURN TO MTWALUME TAXI RANK.

OFFICE MATWALUME TAXI BANK ALONG KWAHLONGWA TRIBAL AUTHORITY ROAD. RIGHT INTO PORT SHEPSTONE, OLD MAIN BOAD. RIGHT INTO BAISLY STREET, LEFT INTO CONNOR STREET ALONG RIGHT INTO REYNOLD STREET INTO PORT SHEPSTONE TAXI RANK AND RETURN ALONG SAME ROUTE INTO REVERSE.

22064C22063U00047688 - 1.7 FROM MTWALUME TAXI RANK TO UMZUMBE

ALONG ISIPOFU ROAD P73 ALONG LEFT TURN INTO PEAKSTONE D895, ALONG LEFT TURN MSWILILI D946, ALONG RETURN FROM KWAHLONGWA STORE PICK AND DROP BACK TO MORRISONS CLINIC TAXI RANK D949 LEFT TURN INTO ETSHENI D950 PICK AND DROP ALONG KWAHLONGWA TRIBAL AUTHORITY TO HIBBERDENE.

ALONG KWAHLONGWA TRIBAL AUTHORITY ROAD RIGHT TURN INTO PORT SHEPSTONE OLD MAIN ROAD RIGHT TURN INTO BAISLY STREET ALONG LEFT TURN INTO CONNOR STREET ALONG RIGHT TURN TO REYNOLD STREET ALONG LEFT TURN TO PORT SHEPSTONE TAXI RANK

USE THE SAME ROUTES AS ABOVE. ALL LOCAL ROUTES DROP AND PICK UPS.

12.4 22064C22063V00047687 - MTWALUME TO HIBBERDENE

ALONG MTWALUME TAXI RANK TO HIBBERDENE LEFT TURN INTO UMZINTO OLD MAIN ROAD, RIGHT TURN INTO MTWALUME STATION79 RIGHT TURN INTO N2 FREEWAY ALONG LEFT TURN INTO HIBBERDENE SPAR TAXI RANK.

22064C22066V10049101 - MTWALUME TO UMZINTO 12.5

FROM MTWALUME TAXI RANK ALONG ISIPOFU OLD MAIN ROAD TO UMZINTO, RIGHT INTO MTWALUME STATION, NC79, LEFT INTO N2 FREEWAY, LEFT INTO INTO IFAFA BEACH, NO R84 (DROP AND PICK UP) AND RETURN TO N2 FREEWAY, ALONG N2, LEFT INTO PARK RYNIE AND PROCEED TO UMZINTO ALONG R104 WEST, RIGHT INTO UMZINTO AND PROCEED TO UMZINTO TAXI RANK.

OFFICIAL MITWALUME TAXI RANK LEFT INTO AND ALONG UMZINTO OLD MAIN ROAD, LEFT INTO ESPERANZA MAIN ROAD TO UMZINTO, RIGHT INTO UMZINTO MAIN ROAD AND PROCEED RIGHT INTO UMZINTO TAXI RANK.

RIGHT INTO PARK RYNIE OLD MAIN ROAD AND PROCEED TO SCOTTBURGH HOSPITAL, RIGHT TURN INTO SCOTTBURGH TAXI RANK, DROP OFF, AND PROCEED ALONG THE SAME ROUTE TO UMZINTO.

ALONG MAIN ROAD, R104 FROM UMZINTO, LEFT INTO PARK RYNIE ROAD RIGHT INTO Nº FREEWAY, LEFT INTO IFAFA BEACH, 184 DROP AND RETURN INTO Nº FREEWAY, LEFT INTO UMZUMBE RIGHT TURN ALONG MTWALUME WEST SIDE OF MTWALUME 179 LEFT INTO PORT SHESPTONE OLD MAIN ROAD ALONG ISIPOFU ROAD, RIGHT INTO MTWALUME TAXI RANK.

FROM UMZINTO TAXI RANK ALONG MAIN ROAD RIGHT TURN INTO HIBBERDENE OLD MAIN RIGHT INTO MTWALUME TAXI RANK



LGKZNG13-2022-JUN

REGION: ALL

12.6 2206LS22066V10047685 - MTWALUME TO UMZINTO

> FROM MTWALUME ALONG OLD MAIN ROAD UMZINTO RIGHT TURN INTO MTWALUME STATION NO79.LEFT TURN INTO N2 FREEWAY LEFT TURN INTO IFAFA BEACH NO84 DROP AND PICK UP BACK TO № FREEWAY ALONG LEFT TURN INTO PARK RYNIE UMZINTO104 ALONG WEST OF PARK RYNIE TO UMZINTO, RIGHT TURN INTO UMZINTO ALONG LEFT TURN INTO UMZINTO TAXI RANK.

FROM MTWALUME TAXI RANK LEFT TURN INTO UMZINTO OLD MAIN ROAD ALONG LEFT TURN INTO ESPERANZA MAIN ROAD TO UMZINTO ALONG RIGHT INTO UMZINTO MAIN ROAD ALONG RIGHT TURN INTO UMZINTO TAXI RANK OR RIGHT TURN INTO PARK RYNIE OLD MAIN ROAD ALONG SCOTTBURGH HOSPITAL RIGHT TURN INTO SCOTTBURGH HOSPITAL RIGHT TURN INTO SCOTTBURGH TAXI RANK DROP OFF OR ALONG PENNINGTON DROP OFF RENISHAW STATION BACK TO UMZINTO TAXI RANK.

RETURN JOURNEY ALONG MAIN ROAD UMZINTO LEFT TURN INTO PARK RYNIE ROAD RIGHT TURN INTO № FREEWAY ALONG LEFT TURN INTO IFAFA BEACH84 DROP BACK INTO № FREEWAY LEFT TURN INTO UMZUMBE RIGHT TURN ALONG MTWALUME79 LEFT TURN INTO PORT SHEPSTONE OLD MAIN ROAD ALONG RIGHT TURN INTO MTWALUME TAXI RANK.

RETURN FROM UMZINTO TAXI BANK ALONG MAIN ROAD RIGHT TURN INTO HIBBERDENE OLD MAIN ROAD ALONG RIGHT TURNS MTWALUME TAXI

2206LS22067A10047684 - MTWALUME TO PORT SHEPSTONE

1.2 FROM MTWALUME TAXI RANK, ALONG OLD MAIN ROAD PORT SHEPSTONE AND HIBBERDENE TURN LEFT INTO HIBBERDENE SPAR TAXI RANK DROP AND PICK UP THEN TURN LEFT INTO PORT SHEPSTONE OLD MAIN ROAD ALONG RIGHT TURN INTO BAISLY STREET RIGHT TURN INTO CONNOR STREET ALONG LEFT TURN INTO REYNOLD STREET ALONG LEFT TURN INTO NELSON MANDELA AVENUE ALONG RIGHT TURN INTO PORT SHEPSTONI TAXI RANK.

-OR-

ALONG OLD MAIN ROAD, RIGHT TURN INTO ANGLICAN CHURCH ROAD ALONG LEFT TURN INTO NELSON MANDELA AVENUE ALONG RIGHT TURN INTO PORT SHEPSTONE TAXI RANK OR ALONG MARBURGH ROAD INTO FACTORIES DROP AND PICK BACK INTO PORT SHEPSTONETAXI RANK.

12.8 2206P32206P300049198 - CHARTER SERVICE.

FROM MTWALUME TAXI ASSOSIATION TO POINT WITHIN THE PROVINCE OF KZN ONLY,NO PICKING UP OR SETTING DOWN OF PASSENGERS AT EN ROUTE.



LGKZNG13-2022-JUN

REGION: ALL

1) Application Number: APP0141707

3) Applicant: NJ LUTHULI ID NO. 6311190323084

Association: MTWALUME TAXI ASSOCIATION

5) Existing Licence Holder: LV LUTHULI

ID NO. 7505115431083

7) Type of application: DECEASED TRANSFER AND NEW OPERATING LICENCE AND CONVERSION

9) Vehicle Type: MINIBUS TAXI

11) Region: UGU-OGWINI

2) Gazette Number: LGKZNG13-2022-JUN

4) Applicant Address: P.O BOX 1068 HIBBERDENE 4220

6) Existing Licence Holder Address: P.O BOX 1068

P.O BOX 1068 HIBBERDENE 4220

8) Operating Licence Number: 1365652

10) 1 X 9-16 (SEATED) + 0 (STANDING)

12.1 22064C21004R10049099 - MTWALUME TO DURBAN METRO

FROM MTWALUME TAXI RANK, TURTON, ALONG ISIPOFU ROAD UP TO THE N2 ALONG THE N2, INTO M4 (ALBERT LUTHULI FREEWAY), LEFT INTO MOORE ROAD OFF-RAMP, RIGHT INTO WARWICK AVENUE, LEFT INTO ETNA LANE AND PROCEED TO AN APPROVED TAXI RANK AT THE CORNER OF CANONGATE ROAD AND WARWICK AVENUE AND RETURN AS PERI.1.

FROM AN APPROVED TAXI RANK AT THE CORNER OF WARWICK AVENUE AND CAONGATE ROAD, LEFT INTO WARWICK AVENUE, RIGHT INTO ALICE STREET, RIGHT INTO MARKET ROAD, LEFT INTO MOORE ROAD, INTO M4 (ALBERT LUTHULI FREEWAY) ALONG THE M4, INTO THE M2 AND PROCEED AS DESCRIBED IN 1, TO THE MTWALUME TAXI RANK.

12.2 22064C2100HE00049100 - MTWALUME TO PORT SHEPSTONE

FROM MTWALUME TAXI RANK, ALONG ISIPOFU ROAD TO OLD MAIN ROAD (PORT SHEPSTONE AND HIBBERDENE) LEFT INTO HIBBERDENE SPAR TAXI RANK (DROP AND PICK UP) LEFT INTO PORT SHEPSTONE OLD MAIN ROAD, TURN RIGHT INTO BAISLY STREET, RIGHT INTO CONNOR STREET, LEFT INTO REVNOLD STREET, LEFT INTO NELSON MANDELA AVENUE, RIGHT INTO PORT SHEPSTONE TAXI RANK.

OR

ALONG MAIN ROAD, RIGHT INTO ANGLICAN CHURCH ROAD, LEFT INTO NELSON MANDELA AVENUE, RIGHT INTO PORT SHEPSTONE TAXI RANK.

ALONG MARBURGH ROAD INTO INDUSTRIAL AREA, DROP AND PICK AND RETURN INTO PORT SHEPSTONE TAXI RANK ALONG THE SAME ROUTE.

RETURN JOURNEY

ALONG NELSON MANDELA AVENUE RIGHT INTO REYNOLD STREET, LEFT INTO ACKEN STREET LEFT INTO DURBAN OLD MAIN ROAD TO HIBBERDENE AND INTO ISIPOFU OLD MAIN ROAD TO UMZUMBE MAGESTERIAL DISTRICT COURT AT TURTON INTO MTWALUME TAXI RANK.

GEFT INTO ISIPOFU ROAD TO MABHELENI SHAYA MOYA TAXI RANK, DROP AND PICK UP, AND RETURN TO MTWALUME TAXI RANK.

FROM MTWALUME TAXI RANK ALONG KWAHLONGWA TRIBAL AUTHORITY ROAD, RIGHT INTO PORT SHEPSTONE OLD MAIN ROAD, RIGHT INTO BAISLY STREET, LEFT INTO CONNOR STREET ALONG RIGHT INTO REYNOLD STREET INTO PORT SHEPSTONE TAXI RANK AND RETURN ALONG SAME ROUTE INTO REVERSE.

12.3 22064C22063U00047688 - 1.7 FROM MTWALUME TAXI RANK TO UMZUMBE

ALONG ISIPOFU ROAD P73 ALONG LEFT TURN INTO PEAKSTONE D895, ALONG LEFT TURN MSWILILI D946, ALONG RETURN FROM KWAHLONGWA STORE PICK AND DROP BACK TO MORRISONS CLINIC TAXI RANK D949 LEFT TURN INTO ETSHENI D950 PICK AND DROP ALONG KWAHLONGWA TRIBAL AUTHORITY TO HIBBERDENE.

ALONG KWAHLONGWA TRIBAL AUTHORITY ROAD RIGHT TURN INTO PORT SHEPSTONE OLD MAIN ROAD RIGHT TURN INTO BAISLY STREET ALONG LEFT TURN INTO CONNOR STREET ALONG RIGHT TURN TO REYNOLD STREET ALONG LEFT TURN TO PORT SHEPSTONE TAXI RANK.

RETURN JOURNEY

USE THE SAME ROUTES AS ABOVE. ALL LOCAL ROUTES DROP AND PICK UPS.

12.4 22064C22063V00047687 - MTWALUME TO HIBBERDENE

ALONG MTWALUME TAXI RANK TO HIBBERDENE LEFT TURN INTO UMZINTO OLD MAIN ROAD, RIGHT TURN INTO MTWALUME STATION79 RIGHT TURN INTO N2 FREEWAY ALONG LEFT TURN INTO HIBBERDENE SPAR TAXI RANK.

12.5 22064C22066V10049101 - MTWALUME TO UMZINTO

FROM MTWALUME TAXI RANK ALONG ISIPOFU OLD MAIN ROAD TO UMZINTO, RIGHT INTO MTWALUME STATION, NC79, LEFT INTO N2 FREEWAY, LEFT INTO IFAFA BEACH, NO PB4 (DROP AND PICK UP) AND RETURN TO N2 FREEWAY, ALONG N2, LEFT INTO PARK RYNIE AND PROCEED TO UMZINTO ALONG R104 WEST, RIGHT INTO UMZINTO AND PROCEED TO UMZINTO TAXI RANK.

TROM MTWALUME TAXI RANK LEFT INTO AND ALONG UMZINTO OLD MAIN ROAD, LEFT INTO ESPERANZA MAIN ROAD TO UMZINTO, RIGHT INTO UMZINTO MAIN ROAD AND PROCEED RIGHT INTO UMZINTO TAXI RANK.

RIGHT INTO PARK RYNIE OLD MAIN ROAD AND PROCEED TO SCOTTBURGH HOSPITAL, RIGHT TURN INTO SCOTTBURGH TAXI RANK, DROP OFF, AND PROCEED ALONG THE SAME ROUTE TO UMZINTO.

RETURN JOURNEY

ALONG MAIN ROAD, R104 FROM UMZINTO, LEFT INTO PARK RYNIE ROAD RIGHT INTO Nº FREEWAY, LEFT INTO IFAFA BEACH, 184 DROP AND RETURN INTO Nº FREEWAY, LEFT INTO UMZUMBE RIGHT TURN ALONG MTWALUME WEST SIDE OF MTWALUME 179 LEFT INTO PORT SHESPTONE OLD MAIN ROAD ALONG ISIPOFU ROAD, RIGHT INTO MTWALUME TAXI RANK.

OTTO UMZINTO TAXI RANK ALONG MAIN ROAD RIGHT TURN INTO HIBBERDENE OLD MAIN RIGHT INTO MTWALUME TAXI RANK.



LGKZNG13-2022-JUN **REGION: ALL**

12.6 2206LS22066V10047685 - MTWALUME TO UMZINTO

> FROM MTWALUME ALONG OLD MAIN ROAD UMZINTO RIGHT TURN INTO MTWALUME STATION NO79.LEFT TURN INTO N2 FREEWAY LEFT TURN INTO IFAFA BEACH NO84 DROP AND PICK UP BACK TO № FREEWAY ALONG LEFT TURN INTO PARK RYNIE UMZINTO104 ALONG WEST OF PARK RYNIE TO UMZINTO, RIGHT TURN INTO UMZINTO ALONG LEFT TURN INTO UMZINTO TAXI RANK.

FROM MTWALUME TAXI RANK LEFT TURN INTO UMZINTO OLD MAIN ROAD ALONG LEFT TURN INTO ESPERANZA MAIN ROAD TO UMZINTO ALONG RIGHT INTO UMZINTO MAIN ROAD ALONG RIGHT TURN INTO UMZINTO TAXI RANK OR RIGHT TURN INTO PARK RYNIE OLD MAIN ROAD ALONG SCOTTBURGH HOSPITAL RIGHT TURN INTO SCOTTBURGH HOSPITAL RIGHT TURN INTO SCOTTBURGH TAXI RANK DROP OFF OR ALONG PENNINGTON DROP OFF RENISHAW STATION BACK TO UMZINTO TAXI RANK.

RETURN JOURNEY ALONG MAIN ROAD UMZINTO LEFT TURN INTO PARK RYNIE ROAD RIGHT TURN INTO № FREEWAY ALONG LEFT TURN INTO IFAFA BEACH84 DROP BACK INTO № FREEWAY LEFT TURN INTO UMZUMBE RIGHT TURN ALONG MTWALUME79 LEFT TURN INTO PORT SHEPSTONE OLD MAIN ROAD ALONG RIGHT TURN INTO MTWALUME TAXI RANK.

RETURN FROM UMZINTO TAXI BANK ALONG MAIN ROAD RIGHT TURN INTO HIBBERDENE OLD MAIN ROAD ALONG RIGHT TURNS MTWALUME TAXI

2206LS22067A10047684 - MTWALUME TO PORT SHEPSTONE

1.2 FROM MTWALUME TAXI RANK, ALONG OLD MAIN ROAD PORT SHEPSTONE AND HIBBERDENE TURN LEFT INTO HIBBERDENE SPAR TAXI RANK DROP AND PICK UP THEN TURN LEFT INTO PORT SHEPSTONE OLD MAIN ROAD ALONG RIGHT TURN INTO BAISLY STREET RIGHT TURN INTO CONNOR STREET ALONG LEFT TURN INTO REYNOLD STREET ALONG LEFT TURN INTO NELSON MANDELA AVENUE ALONG RIGHT TURN INTO PORT SHEPSTONI TAXI RANK.

-OR-

ALONG OLD MAIN ROAD, RIGHT TURN INTO ANGLICAN CHURCH ROAD ALONG LEFT TURN INTO NELSON MANDELA AVENUE ALONG RIGHT TURN INTO PORT SHEPSTONE TAXI RANK OR ALONG MARBURGH ROAD INTO FACTORIES DROP AND PICK BACK INTO PORT SHEPSTONETAXI RANK.

12.8 2206P32206P300049198 - CHARTER SERVICE.

FROM MTWALUME TAXI ASSOSIATION TO POINT WITHIN THE PROVINCE OF KZN ONLY,NO PICKING UP OR SETTING DOWN OF PASSENGERS AT EN ROUTE.



LGKZNG13-2022-JUN

REGION: ALL

Application Number: APP0141709 1)

Applicant: KA DLAMINI 3) ID NO 4708140343082

Association: UMLAZI NORTH TAXI OWNERS ASSOCIATION

Existing Licence Holder: S DLAMINI ID NO. 4504285201080 5)

Gazette Number: LGKZNG13-2022-JUN 2)

Applicant Address: 4) D44 SILWANE ROAD UMLAZI 4066

Existing Licence Holder Address: F672 UMLAZI TOWNSHIP 6)

PO UMLAZI KZN

KWA-ZULU NATAL

4031

8) Operating Licence Number: LGKZN1203000324

1 X 14 (SEATED) + 0 (STANDING) 10)

7) Type of application: DECEASED TRANSFER

Vehicle Type: MINIBUS Region: NINGIZMU 2

11)

2202IR2001A900048880 - UMLAZI - UMLAZI TAXI RANK
FROM APPROVED TAXI RANK UMLAZI STATION NORTH SIDE ALONG SOKESIMBONE ROAD, TURN LEFT INTO KING DINGANE LEFT INTO SIBUSISO
MDAKANE ROAD BECOMING ROAD R1902, PICK AND 'DROP, TURN LEFT INTO PRINCE MCWAYIZENI AND TURN LEFT INTO ISIPINGO OLD MAIN ROAD
LEFT TO APPROVED TAXI RANK AT ALEXANDRA ROAD, LEFT INTO CHURCH LANE, TURN RIGHT INTO NWABI ROAD BACK TO ISIPINGO OLD MAIN ROAD
AND PROCEED TO UMLAZI TAXI RANK ALONG THE SAME ROUTE IN REVERSE.

AND PROCEED TO UMLAZI AXI HANK ALONG THE SAME HOUTE IN REVERSE.

2202IR2202IR00048886 - CONDITIONS 1. ALL PASSENGERS WILL BE PICKED UP AND DROPPED OFF IN AREAS DESIGNATED BY THE MUNICIPALITY FOR SUCH PURPOSES2. NO PICK UP OF PASSENGERS WILL BE EFFECTED IN AREAS WHICH DO NOT FALL UNDER THE JURISDICTION OF THE ASSOCIATION SAVE PASSENGERS WHO ARE BEING CONVEYED DIRECTLY TO THE STARTING POINT3. ENTRY OR RANKING ON PRIVATE PROPERTY IS NOT PERMITTED WITHOUT THE WRITTEN PERMISSION OF THE LANDLORD, A COPY OF WHICH MUST BE SUPPLIED TO THE BOARD 4. WITHOUT HAVING ENTERED INTO AN AGREEMENT WITH OTHER OPERATORS ON A COMMON ROUTE AS CONTEMPLATED SECTION 88(2)(B) OF ACT 22 OF 2000, THE PICKING UP OR SETTING DOWN OF PASSENGERS ON SUCH ROUTE IS NOT PERMITTED. A COPY OF SUCH AGREEMENT MUST BE SUPPLIED TO THE BOARD 5. AT RANKS, WHETHER ON STREET OR OFF STREET, ONLY THE TAXIS THAT CAN BE ACCOMMODATED IN THE DEMARCATED AREA MAY OCCUPY THE RANK. EXCESS VEHICLES MUST HOLD ELSEWHERE 6. NO PICKING UP OR SETTING DOWN DOWN OF PASSENGERS PERMITTED ON ROUTE 5 ALONG THE WESTERN FREEWAY (N3) AND THE M13 EITHER WAY. 12.2

12.3 2202IR239IVY00048878 - UMLAZI TO QUEEN STREET

FROM APPROVED TAXI RANK UMLAZI STATION NORTH SIDE INTO SOKESIMBONE ROAD LEFT INTO KING DINGANE BORABORA TURN AROUND TO KING DINGANE, LEFT INTO SIBUSISO MDAKANE ROAD R1902 PICK N' DROP LEFT INTO MANGOSUTHU HIGH WAY PICK 'N DROP LEFT INTO PRINCE MSHIYENI MEMORIAL HOSPITAL, BACK TO MANGOSUTHU HIGHWAY, LEFT INTO R02, RIGHT INTO MAY, LEFT INTO MOORE ROAD RIGHT INTO WARWICK AVENUE, TURN RIGHT TO WEST STREET DROP PASSENGERS ALONG WEST STREET RIGHT INTO POINT ROAD RIGHT INTO FISHER STREET, RIGHT INTO SHEPSTONE STREET, LEFT INTO PINE STREET, RIGHT INTO FISHED STREET, LEFT INTO QUEEN STREET TAXI RANK AND PROCEED TO QUEEN

FROM QUEEN STREET, RIGHT INTO RUSSELL STREET, LEFT INTO LEOPOLD STREET, LEFT INTO MARKET ROAD, INTO THE SERVICE ROAD BEHIND THE ENGLISH MARKET, AND PROCEED TO THE TAXI RANK.

FROM QUEEN STREET TAXI RANK, RIGHT INTO RUSSELL STREET, LEFT INTO LEOPOLD STREET, LEFT INTO MARKET ROAD, INTO WILLIAMS ROAD, LEFT INTO MOORE ROAD, INTO INKOSI ALBERT LUTHULI FREEWAY (M), AND PROCEED TO UMLAZI ALONG THE FORWARD ROUTE IN REVERSE.

FROM WARWICK AVENUE TAXI RANK, LEFT INTO WEST STREET, RIGHT INTO WILLIAMS ROAD, LEFT INTO MOORE ROAD, INTO INKOSI ALBERT LUTHUL FREEWAY (M4), AND PROCEED TO UMLAZI ALONG THE FORWARD ROUTE IN REVERSE NB:NO PICKING UP OF PASSENGERS IN THE CBD ON THE INWARD JOURNEY AND NO DROPPING OFF ON THE OUTWARD JOURNEY.

12.4 2202IR239QA300048879 - UMLAZI- DALTON ROAD (INANDA NU).

> FROM APPROVED TAXI RANK UMLAZI STATION NORTH SIDE SOKESIMBONE ROAD, LEFT INTO KING DINGANE, BORABORA TURN TO KING DINGANE INTO SIBUSISO MDAKANE ROAD BECOMING ROAD R1902, PICK 'N DROP, JOINING SOUTH COAST ROAD, EDWIN SWALES VC DRIVE, MY RIGHT INTO SARNIA ROAD PASS ROSSBURGH, RIGHT TURN UMBILO ROAD RIGHT TURN GALE STREET TURN RIGHT INTO DALTON ROAD TO APPROVED TAXI STOF IN DALTON ROAD

RETURN.
FROM DALTON ROAD, TURN RIGHT INTO WILLIAMS ROAD, INTO SYDNEY ROAD, INTO SARNIA, UMBILO ROAD, INTO EDWIN SWALES VC DRIVE (MP),
RIGHT INTO SOUTH COAST ROAD, INTO MANGOSUTHU HIGHWAY (M80), RIGHT INTO ROAD 1902 INTO SIBUSISO MDAKANE AND PROCEED AS PER
FORWARD ROUTE IN REVERSE TO UMLAZI TAXI RANK AT UMLAZI STATION NORTH SIDE.

2202IR239BKG00048881 - UMLAZI - R102 DURBAN INT. M30 UMLAZI OFF RAMP (MEREWENT) FROM APPROVED TAXI RANK UMLAZI STATION NORTH SIDE SOKESIMBONE ROAD TURN LEFT KING DINGANE, BORABORA ROAD TURN AROUND BACK INTO KING DINGANE LEFT INTO SIBUSISO MDAKANE ROAD BECOMING ROAD R1902 PICK 'N DROP, TURN LEFT INTO PRINCE MCWAHYENZI AND TURN LEFT INTO ISIPINGO OLD MAIN ROAD, TURN RIGHT INTO RANA ROAD, TURN BIGHT INTO R102 TURN LEFT INTO PROSPECTION INDUSTRIAL AREA, 12.5

PICK - UP AND SET DOWN AND RETURN TO UMLAZI NORTH TAXI RANK ALONG THE SAME ROUTE IN REVERSE

2202IR2395FB00048882 - UMLAZI - SWANFIELD ROAD (ASHLEY). 12.6

> FROM APPROVED TAXI RANK UMLAZI STATION NORTH SIDE SOKESIMBONE TURN LEFT KING DINGANE BORABORA TURN AROUND BACK TO KING DINGANE LEFT SIBUSISO MDAKANE ROAD BECOMING ROAD R1902 PICK 'N DROP TURN LEFT MANGOSUTHU HIGHWAY PICK 'N DROP PRINCE MSHIYENI MEMORIAL HOSPITAL TURN LEFT TO R102 UMBILO ROAD, BEREA ROAD AND PROCEED INTO AND ALONG THE WESTERN FREEWAY (18) TURN LEFT INTO M13 AND TURN LEFT INTO M15 AND TURN LEFT INTO RANK IN REVERSE



LGKZNG13-2022-JUN

REGION: ALL

Application Number: APP0141712 1)

Applicant: BA SHINGA 3) ID NO. 4806055492082

Association: LINDELANI TAXI ASSOCIATION

Existing Licence Holder: NA SIBIYA 5)

ID NO. 5205095508081

Applicant Address: 4)

BOX 76194 MARBLERAY 4035

Existing Licence Holder Address: 14 LONERICH PLACE 6) NEWLANDS WEST

DYRBAN

Operating Licence Number: LGKZN1403002482 8)

Gazette Number: LGKZNG13-2022-JUN

10) 1 X 15 (SEATED) + 0 (STANDING)

Type of application: NORMAL TRANSFER

Vehicle Type: MINIBUS 9) Region: GREATER NORTH 11)

12.1 2206MK2206SA00049184 - LINDELANI TO PHOENIX TAXI RANK

INTO DUKUZA STREET, INTO VXAMU DRIVE, RIGHT INTO IHOLBHE DRIVE, RIGHT INTO ITHENDELE DRIVE, LEFT INTO NTUZUMA ACCESS ROAD, INTO INDUSTRIAL PARK ROAD, LEFT INTO PHOENIX HIGHWAY, RIGHT INTO PARTHENON STREET, LEFT AND PROCEED TO PHOENIX TAXI RANK DIRECT AND RETURN ALONG THE SAME ROUTE IN REVERSE

2)

2206MK21004R00049182 - LINDELANI TO DURBAN

FORWARD ROUTE A

FORMAND ROUTE A
FROM AN INFORMAL RANK (KWANDLANZI) ON NEW ROAD, ALONG NEW ROAD, LEFT INTO VXAMU AVENUE, OR, (RIGHT INTO DUKUZA STREET, LEFT
INTO STREET NO.106604), RIGHT INTO STREET RO.106487, ALONG STREET NO.106687, INTO STREET NO.1066885, INTO STREET
NO.1066883, RIGHT INTO INGCEBO DRIVE, LEFT INTO NEWLANDS EXPRESS WAY, RIGHT INTO HANGELA STREET, RIGHT
INTO NEWLANDS EXPRESS WAY, LEFT INTO CASTLEHILL DRIVE, LEFT INTO HILLDALE DRIVE, RIGHT INTO BRIARDALE DRIVE, RIGHT INTO INANDA ROAD (M21).

1.2 FROM AN INFORMAL RANK (KWANDLANZI) LINDELANI ON NEW ROAD, ALONG NEW ROAD, LEFT INTO NEWLANDS EXPRESS WAY, TURN RIGHT INTO AN UNNAMED ROAD TO THE QUARRY, ALONG THIS ROAD PASSING THE ROAD TO EMOLWENI CEMETERY. CONTINUE UNTIL THE QUARRY AND RETURN ALONG THE SAME ROUTE TO NEWLANDS EXPRESS WAY, TURN RIGHT INTO DUKUZA ROAD, TURN RIGHT INTO DIKUZA ROAD, TURN RIGHT INTO NEWLANDS EXPRESS WAY, TO NEWLANDS EXPR LEFT INTO CASTLEHILL DRIVE, LEFT INTO HILĹDALE DRIVE, RIGHT INTO BRIAĎALE DRIVE, RIGHT INTO INAŃDA ROAD (№1)

1.3 FORWARD ROUTE FROM INFORMAL TAXI RANK ON DUKUZA STREET LINDELANI NEAR NEWLANDS EXPRESS WAY (DIRT ROAD), ALONG DUKUZA STREET, INTO VXAMU AVENUE, RIGHT INTO STREET NO106487, ALONG STREET NO 106487, TURN RIGHT INTO STREET NO 106583, RIGHT INTO INGCEBO DRIVE, LEFT INTO NEWLANDS EXPRESS WAY, RIGHT INTO KHANGELA STREET, ALONG KHANGELA STREET, RIGHT INTO NEWLANDS EXPRESS WAY, LEFT INTO CASTLEHILL DRIVE, LEFT INTO HILLDALE DRIVE, RIGHT INTO BRIADALE DRIVE, RIGHT INTO INANDA ROAD 👣

NB ALL THE ROUTES BELOW ORIGINATE FROM THE ABOVE STARTING POINTS.

ALTERNATE BOUTE

I.4. FORWARD ROUTE
INANDA ROAD (M21), INTO INANDA HIGHWAY, BACK INTO INANDA ROAD (M21), INTO SEA COWALAKE ROAD, RIGHT INTO NORTH COAST ROAD, INTO UMGENI ROAD (R102), INTO SOLDIERS WAY TAXIRANK, OR FIELD STREET, LEFT INTO LEOPOLD STREET, RIGHT INTO WARWICK AVENUE, LEFT INTO ETNA LANE PROCEEDING TO WARWICK AVENUE/CANONGATE ROAD TAXI RANK.

INANDA ROAD (M21), INTO INANDA HIGHWAY, BACK INTO INANDA ROAD (M21), RIGHT INTO AN ON RAMP TO THE №, LEFT INTO NEW UMGENI ROAD (M19), ALONG M19, RIGHT INTO ALPINE ROAD (M10), INTO BRICKFIELD ROAD, RIGHT INTO RANDLES ROAD, LEFT INTO AN ON RAMP TO THE №, EASTBOUND, ALONG THE №, INTO COMMERCIAL RAO, LEFT INTO HELD STREET, AND PROCEED TO SOLDIERS WAY TAXI RANK, OR ALONG FIELD STREET, LEFT INTO LEOPOLD STREET, RIGHT INTO WARWICK AVENUE, LEFT INTO ETNA AND PROCEED TO WARWICK AVENUE/CANONGATE ROAD

1.6 FORWARD ROUTE

INANDA ROAD (21), INTO INANDA HIGHWAY, BACK INTO INANDA ROAD (№1), RIGHT INTO THE ON RAMP TO THE №, ALONG THE №, LEFT INTO N3 OFF-RAMP, ALONG THE №, INTO COMMERCIAL ROAD, LEFT INTO FIELD STREET AND PROCEED TO SOLDIERS WAY, OR ALONG FIELD STREET, LEFT INTO LEOPOLD STREET, RIGHT INTO WARWICK AVENUE, LEFT INTO ETNA LANE AND PROCEED TO WARWICK AVENUE/CANONGATE ROAD TAXI RANK. N.B. ALL THE ROUTES BELOW (ROUTES 1-7) ORIGINATE FROM THE ABOVE ROUTES. A, B OR C.

FORWARD ROUTE IA INANDA HIGHWAY, BACK INTO INANDA ROAD (N21) INTO SEA COW LAKE ROAD, RIGHT INTO NORTH COAST ROAD, INTO UMGENI ROAD, INTO SOLDIERS WAY, RIGHT INTO FIELD STREET, AND PROCEED TO SOLDIERS WAY TAXI RANK, OR ALONG FIELD STREET, LEFT INTO LEOPOLD STREET, RIGHT INTO WARWICK AVENUE, LEFT INTO ETNA LANE PROCEEDING TO WARWICK AVENUE/CANONGATE ROAD TAXI RANK. A, B

INANDA ROAD (M21) INTO INANDA HIGHWAY, BACK INTO INANDA ROAD (M21), RIGHT INTO AN ON-RAMP TO THE N2, LEFT INTO NEW UMGENI ROAD (M19), ALONG M19, RIGHT INTO ALPINE ROAD (M10), INTO BRICKFIELAD ROAD, RIGHT INTO RANDLES ROAD, LEFT INTO AN ON-RAMPT O THE N3, EASTBOUND, ALONG THE N5, INTO COMMERCIAL ROAD, LEFT INTO FIELD STREET AND PROCEED TO SOLDIERS WAY TAXI RANK, OR ALONG FIELD STREET, LEFT INTO LEOPOLD STREET, RIGHT INTO WARWICK AVENUE, LEFT INTO ETNA LANE PROCEEDING TO WARWICK AVENUE/CANONGATE ROAD TAXI RANK.

HOAD TAX! HANK.
FORWARD ROUTE 1C
INANDA ROAD (M21) INTO INANDA HIGHWAY, BACK INTO INANDA ROAD (M21), RIGHT INTO AN ON-RAMP TO THE N2, ALONG THE N2, LEFT INTO THE N3
OFF-RAMP, ALONG THE N8, INTO COMMERCIAL ROAD, LEFT INTO FIELD STREET AND PROCEED TO SOLDIERS WAY, OR. ALONG FIELD STREET, LEFT
INTO LEOPOLD STREET, RIGHT INTO WARWICK AVENUE, LEFT INTO ETNA LANE AND PROCEED TO WARWICK AVENUE/ CANONGATE ROAD TAXI RANK

12.3 2206MK2206U800049193 - LINDELANLTO UMHLANGA BOCKS

> FROM LINDELANI TAXI RANK, ALONG THE ROUTES DESCRIBED IN ABOVE, INTO NEWLANDS EXPRESS WAY, LEFT INTO MPANGELE ROAD, ALONG MPANGELE ROAD, LEFT INTO MALANDELA ROAD, ALONG MALANDELA ROAD, RIGHT INTO THE ON-RAMP TO KWAMASHU HIGHWAY (MS), ALONG M25 INTO RIO2, LEFT INTO RINALDO ROAD, LEFT INTO LIGHTHOUSE ROAD, LEFT INTO TANAGER WAY AND PROCEED TO AN APPROVED TAXI RANK ON TANAGER WAY DIRECT AND RETURN ALONG THE SAME ROUTE IN REVERSE ALTERNATE

> ACLEMBALE (M2), LEFT INTO THE ON-RAMP TO THE NATIONAL ROUTE (N2), ALONG THE N2, LEFT INTO THE OFF-RAMP TO M41, RIGHT INTO M41, ALONG M41, LEFT INTO UMHLANGA ROCKS DRIVE, ALONG M41, LEFT INTO UMHLANGA ROCKS DRIVE, TURN RIGHT INTO LIGHTHOUSE ROAD, LEFT INTO TANAGER WAY AND PROCEED TO THE APPROVED TAXI RANK ON TANAGER WAY DIRECT AND RETURN ALONG THE SAME ROUTE IN REVERSE.



LGKZNG13-2022-JUN

REGION: ALL

12.4 2206MK2206RK00049180 - LINDELANI TO PINETOWN.

FROM INANDA ROAD (M21), INTO INANDA HIGHWAY, BACK INTO INANDA ROAD (M21), RIGHT INTO THE ON-RAMP TO THE N2, RIGHT INTO UMGENI ROAD (M19), ALONG M19., TURN RIGHT INTO BLAIR ATHOLL ROAD (M32), INTO SHEPSTONE ROAD (M32), OR LEFT INTO CHELSEA AVENUE, LEFT INTO ESCOM ROAD, RIGHT INTO ST. JOHN'S AVENUE, RIGHT INTO OLD MAIN ROAD, LEFT INTO CROMPTON ROAD, RIGHT INTO HILL STREET AND PROCEED TO THE END POINT DIRECT AND RETURN.

2.2 ALONG THE ABOVE ROUTES, INTO OLD MAIN ROAD, INTO RICHMOND ROAD, RIGHT INTO ALEXANDER ROAD, LEFT INTO ALBERT STREET, RIGHT INTO MALCOLM ROAD, RIGHT INTO CIRCUIT ROAD, INTO KYALAMI ROAD, RIGHT INTO HILLCLIMB ROAD, LEFT INTO TRAFFORD ROAD, RIGHT INTO ALEXANDER ROAD, TO THE END POINT ON ALEXANDER ROAD DIRECT AND RETURN.

12.5 2206MK21004R00049178 - LINDELANI TO DURBAN.

1.1 FROM AN INFORMAL RANK (KWANDLANZI), LINDELANI ON NEW ROAD, ALONG NEW ROAD, LEFT INTO VXAMU AVENUE, OR, (RIGHT INTO DUKUZA STREET, LEFT INTO STREET NO.106804), RIGHT INTO STREET NO.106487, ALONG STREET NO.106487, TURN RIGHT INTO STREET NO.106588, IN

1.2 FROM AN INFORMAL RANK (KWANDLANZI), LINDELANI ON NEW ROAD, ALONG NEW ROAD, LEFT INTO NEWLANDS EXPRESS WAY, TURN RIGHT INTO AN UNNAMED ROAD TO THE QUARRY, ALONG THIS ROAD PASSING THE ROAD TO EMOLWENI CEMETRY, CONTINUE UNTIL THE QUARRY AND RETURN ALONG THE SAME ROUTE TO NEWLANDS EXPRESS WAY, TURN RIGHT INTO NEWLANDS EXPRESS WAY, TURN RIGHT INTO DUKUZA ROAD, TURN RIGHT INTO NEWLANDS EXPRESS WAY, LEFT INTO KHANGELA STREET, ALONG KHANGELA STREET, RIGHT INTO NEWLANDS EXPRESS WAY, TURN LEFT INTO CASTLEHILL DRIVE, LEFT INTO HILLDALE DRIVE, RIGHT INTO BRIARDALE DRIVE, RIGHT INTO INANDA ROAD (M21).

1.3 FROM AN INFORMAL TAXI RANK ON DUKUZA STREET LINDELANI NEAR NEWLANDS EXPRESS WAY (DIRT ROAD), ALONG DUKUZA STREET, INTO VXAMU AVENUE, RIGHT INTO STREET NO.106487. ALONG STREET NO.106487, TUDN RIGHT INTO STREET NO.106588, RIGHT INTO STREET NO.106588, RIGHT INTO INGCEBO DRIVE, LEFT INTO NEWLANDS EXPRESS WAY, RIGHT INTO KHANGELA STREET, ALONG KHANGELA STREET, RIGHT INTO NEWLANDS EXPRESS WAY, LEFT INTO CASTLEHILL DRIVE, LEFT INTO HILLDALE DRIVE, RIGHT INTO BRIARDALE DRIVE, RIGHT INTO INANDA ROAD (M21).

N.B. ALL THE ROUTES BELOW ORIGINATE FROM THE ABOVE STARTING POINTS.

ALTERNATE ROUTE: 1.4 FORWARD ROUTE INANDA ROAD (№1), INTO INANDA HIGHWAY, BACK INTO INANDA ROAD (№1), INTO SEA COW LAKE ROAD, RIGHT INTO NORTH COAST ROAD, INTO UMGENI ROAD (R102), INTO SOLDIERS WAY, RIGHT INTO PINE STREET INTO FIELD STREET AND PROCEED TO SOLDIERS WAY TAXI RANK, OR FIELD STREET, LEFT INTO LEOPOLD STREET, RIGHT INTO WARWICK AVENUE, LEFT INTO ETNA LANE PROCEEDING TO WARWICK AVENUE/CANONGATE ROAD TAXI RANK.

1.5 FROM INANDA ROAD (M21), INTO INANDA HIGHWAY, BACK INTO INANDA ROAD (M21), RIGHT INTO AN ON-RAMP TO THE N2, LEFT INTO NEW UMGENI ROAD (M19), ALONG M19, RIGHT INTO ALPINE ROAD (M10), INTO BRICKFIELD ROAD, RIGHT INTO RANDLES ROAD, LEFT INTO AN ON-RAMP.

12.6 2206MK2206M100049179 - LINDELANI TO POINT

FROM INANDA ROAD (M21), INTO INANDA HIGHWAY, BACK INTO INANDA ROAD (№1), INTO SEA COW LAKE ROAD, RIGHT ITNO NORTH COAST ROAD, INTO UMGENI ROAD, LEET INTO ARGYLE ROAD, RIGHT INTO STANGER STREET, LEET INTO ORDINANCE ROAD, LEFT INTO STANGER STREET, LEFT INTO ORDINANCE ROAD, LEFT INTO STALET, RIGHT INTO FIELD STREET, AND PROCEED TO SOLDIERS WAY TAXI RANK, OR, LEFT INTO LEOPOLD STREET, RIGHT INTO WARWICK AVENUE, LEFT INTO ETNA LANE AND PROCEED TO WARWICK AVENUE/CANONGATE TAXI RANK.

2206MK2206U800049183 - LINDELANI TO UMHLANGA ROCKS 12.7

ALONG THE ROUTES DESCRIBED IN (A, B OR C) ABOVE, INTO NEWLANDE EXPRESS WAY, LEFT INTO MPANGELE ROAD, ALONG MPANGELE ROAD, LEFT INTO MALANDELA ROAD, ALONG MALANDELA ROAD, RIGHT INTO THE ON-RAMP TO KWAMASHU HIGHWAY (125), ALONG M25 INTO R102, LEFT INTO RINALDO ROAD, LEFT INTO UMHLANGA ROCKS DRIVE (M12), INTO LIGHTHOUSE ROAD TO AN APPROVED TAXI RANK ON TANAGER WAY.

ALTERNATIVE ROUTE.

FROM KWAMASHU HIGHWAY (M25), LEFT INTO THE ON-RAMP TO THE NATIONAL ROUTE (N2), ALONG THE N2, LEFT INTO THE OFF-RAMP TO M41, RIGHT ITNO M41, ALONG M41, LEFT INTO UMHLANGA ROCKS DRIVE OFF-RAMP, TURN LEFT INTO UMHLANGA ROCKS DRIVE, ALONG UMHLANGA ROCKS DRIVE, TURN RIGHT INTO LIGHTHOUSE ROAD, LEFT INTO TANAGER WAY AND PROCEED TO THE END POINT ON TANAGER WAY DIRECT AND RETURN ALONG THE SAME ROUTE IN REVERSE

12.8

2206MK2206SA00049192 - FORWARD ROUTE 3. LINDELANI TO PHOENIX TAXI RANK FROM LINDELANI TAXI RANK ON DUKUZA STREET, ALONG DUKUZA STREET, INTO VXAMU DRIVE, RIGHT INTO IHOLBHE DRIVE, RIGHT INTO ITHENDELE DRIVE, LEFT INTO NTUZUMA ACCESS ROAD, INTO INDUSTRIAL PARK ROAD, LEFT ONTO PHOENIX HIGHWAY, RIGHT INTO PARTHENON STREET, LEFT AND PROCEED TO PHOENIX TAXI RANK DIRECT AND RETURN ALONG THE SAME ROUTE IN REVERSE.

12.9 21004R2206MK00049186 - DURBAN METRO TO LINDELANI

7.1. DURBAN TO LINDELANI FROM CANONGATE ROAD / WARWICK AVENUE TAXI RANK.

RIGHT INTO ETNA LANE, LEFT INTO WARWICK AVENUE, RIGHT INTO ALICE STREET, LEFT INTO ALBERT STREET, INTO UMGENI ROAD, ALONG UMGEN ROAD, INTO NORTH COAST ROAD, LEFT INTO SEA COW LAKE ROAD, INTO INANDA ROAD (M21), INTO INANDA HIGHWAY, LEFT INTO NEWLANDS WEST DRIVE, ALONG NEWLANDS WEST DRIVE, RIGHT INTO CASTLEHILL DRIVE, LEFT INTO NEWLANDS EXPRESS WAY AND PROCEED TO LINDELANI USING EITHER ROUTE 1.1,1.2,OR 1.3 ABOVE IN REVERSE DIRECTION.

7.2 ALTERNATIVELY.

INANDA ROAD (M21), LEFT INTO BRIADALE DRIVE, LEFT INTO HILLDALE DRIVE, RIGHT INTO CASTLEHILL DRIVE, RIGHT INTO NEWLANDS EXPRESS WAY AND PROVED TO LINDELANI USING ANY OF ROUTES1.1, 1.2 OR 1.3 IN REVERSE.

12.10 239,12Q2206MK00049188 - SQLDIERS WAY (DURBAN CBD) TO LINDELANI

FROM SOLDIERS WAY TAXI RANK, RIGHT INTO FIELD STREET, INTO ALBERT STREET, INTO UMGENI ROAD (1802), INTO NORTH COAST ROAD, LEFT INTO SEA COW LAKE ROAD, INTO INANDA ROAD (1/21), ALONG INANDA ROAD, INTO INANDA HIGHWAY AND CONTINUE AS PER THE RETURN ROUTES IN 1A OR 1C ABOVE.

AI TERNATIVEI Y

FROM SOLDIERS WAY TAXI RANK, RIGHT INTO FIELD STREET, LEFT INTO LEOPOLD STREET, ALONG LEOPOLD STREET, INTO CANONGATE ROAD, INTO THE N3, WESTBOUND, ALONG THE N3, INTO THE ON-RAMP TO THE N2, ALONG THE N2, LEFT INTO INANDA ROAD OFF-RAMP, LEFT INTO INANDA ROAD (M21), INTO INANDA HIGHWAY AND CONTINUE AS PER ANY OF THE ABOVE ROUTES.



LGKZNG13-2022-JUN **REGION: ALL**

Applicant: □ TANSNAT COACHLINES(PTY)LTD ID NO. 2001/011994/07
Association: NOT AVAILABLE 3)

Existing Licence Holder: NOT APPLICABLE **ID NO.** NOT APPLICABLE 5)

Type of application: NEW OPERATING LICENCE

Vehicle Type: BUS 11) Region: AMAJUBA 2) Gazette Number: LGKZNG13-2022-JUN

Applicant Address: 4) PRIVATE BAG X6628 NEWCASTLE 2940

Existing Licence Holder Address: NOT APPLICABLE 6)

Operating Licence Number: NOTAVAILABLE

1 X 36+ (SEATED) + 0 (STANDING) 10)

KZPRERC2825254 - FROM NO.05 GUTENBERG ROAD, NEWCASTLE TO PRE-ARRANGED PICK UP POINTS WITHIN THE PROVINCE OF KWAZULU/NATAL AND RETURN ONLY.



LGKZNG13-2022-JUN **REGION: ALL**

1) Application Number: APP0141719

Applicant: □ TANSNAT COACHLINES(PTY)LTD ID NO. 2001/011994/07
Association: NOT AVAILABLE 3)

Existing Licence Holder: NOT APPLICABLE **ID NO.** NOT APPLICABLE 5)

Type of application: NEW OPERATING LICENCE

Vehicle Type: BUS

11) Region: AMAJUBA

2) Gazette Number: LGKZNG13-2022-JUN

Applicant Address: 4) PRIVATE BAG X6628 NEWCASTLE 2940

Existing Licence Holder Address: NOT APPLICABLE 6)

Operating Licence Number: NOTAVAILABLE

1 X 36+ (SEATED) + 0 (STANDING) 10)

KZPRERC2825254 - FROM NO.05 GUTENBERG ROAD, NEWCASTLE TO PRE-ARRANGED PICK UP POINTS WITHIN THE PROVINCE OF KWAZULU/NATAL AND RETURN ONLY.



LGKZNG13-2022-JUN

REGION: ALL

Applicant: □ TANSNAT COACHLINES (PTY)LTD ID NO. 2001/011994/07
Association: NOT AVAILABLE 3)

Existing Licence Holder: NOT APPLICABLE **ID NO.** NOT APPLICABLE 5)

Type of application: NEW OPERATING LICENCE Vehicle Type: BUS

11) Region: AMAJUBA

2) Gazette Number: LGKZNG13-2022-JUN

Applicant Address: 4) PRIVATE BAG X6628 NEWCASTLE 2940

Existing Licence Holder Address: NOT APPLICABLE 6)

Operating Licence Number: NOTAVAILABLE 8)

1 X 36+ (SEATED) + 0 (STANDING) 10)

KZPRERC2825254 - FROM NO.05 GUTENBERG ROAD, NEWCASTLE TO PRE-ARRANGED PICK UP POINTS WITHIN THE PROVINCE OF KWAZULU/NATAL AND RETURN ONLY.



GAZETTE LGKZNG13-2022-JUN

REGION: ALL

1) Application Number: APP0141722

Applicant: □ TANSNAT COACHLINES(PTY)LTD ID NO. 2001/011994/07
Association: NOT AVAILABLE 3)

Existing Licence Holder: NOT APPLICABLE **ID NO.** NOT APPLICABLE 5)

Type of application: NEW OPERATING LICENCE

Vehicle Type: BUS

11) Region: AMAJUBA

2) Gazette Number: LGKZNG13-2022-JUN

Applicant Address: 4) PRIVATE BAG X6628 NEWCASTLE 2940

Existing Licence Holder Address: NOT APPLICABLE 6)

Operating Licence Number: NOTAVAILABLE

1 X 36+ (SEATED) + 0 (STANDING) 10)

KZPRERC2825254 - FROM NO.05 GUTENBERG ROAD, NEWCASTLE TO PRE-ARRANGED PICK UP POINTS WITHIN THE PROVINCE OF KWAZULU/NATAL AND RETURN ONLY.



LGKZNG13-2022-JUN

REGION: ALL

1)	Application Number	APP0141723
----	--------------------	------------

Applicant: □ TANSNAT COACHLINES (PTY)LTD ID NO. 2001/011994/07
Association: NOT AVAILABLE 3)

Existing Licence Holder: NOT APPLICABLE **ID NO.** NOT APPLICABLE 5)

Type of application: NEW OPERATING LICENCE

Vehicle Type: BUS 11) Region: AMAJUBA

2) Gazette Number: LGKZNG13-2022-JUN

Applicant Address: 4) PRIVATE BAG X6628 NEWCASTLE 2940

Existing Licence Holder Address: NOT APPLICABLE 6)

Operating Licence Number: NOTAVAILABLE

1 X 36+ (SEATED) + 0 (STANDING) 10)

KZPRERC2825254 - FROM NO.05 GUTENBERG ROAD, NEWCASTLE TO PRE-ARRANGED PICK UP POINTS WITHIN THE PROVINCE OF KWAZULU/NATAL AND RETURN ONLY.



LGKZNG13-2022-JUN **REGION: ALL**

Applicant: □ TANSNAT COACHLINES (PTY)LTD ID NO. 2001/011994/07
Association: NOT AVAILABLE 3)

Existing Licence Holder: NOT APPLICABLE **ID NO.** NOT APPLICABLE 5)

Type of application: NEW OPERATING LICENCE

Vehicle Type: BUS

11) Region: AMAJUBA

2) Gazette Number: LGKZNG13-2022-JUN

Applicant Address: 4) PRIVATE BAG X6628 NEWCASTLE 2940

Existing Licence Holder Address: NOT APPLICABLE 6)

Operating Licence Number: NOTAVAILABLE

1 X 36+ (SEATED) + 0 (STANDING) 10)

KZPRERC2825254 - FROM NO.05 GUTENBERG ROAD, NEWCASTLE TO PRE-ARRANGED PICK UP POINTS WITHIN THE PROVINCE OF KWAZULU/NATAL AND RETURN ONLY.



LGKZNG13-2022-JUN **REGION: ALL**

1) Application Number: APP0141725

Applicant: □ TANSNAT COACHLINES(PTY)LTD ID NO. 2001/011994/07
Association: NOT AVAILABLE 3)

Existing Licence Holder: NOT APPLICABLE **ID NO.** NOT APPLICABLE 5)

Type of application: NEW OPERATING LICENCE

Vehicle Type: BUS

11) Region: AMAJUBA

2) Gazette Number: LGKZNG13-2022-JUN

Applicant Address: 4) PRIVATE BAG X6628 NEWCASTLE 2940

Existing Licence Holder Address: NOT APPLICABLE 6)

Operating Licence Number: NOTAVAILABLE

1 X 36+ (SEATED) + 0 (STANDING) 10)

KZPRERC2825254 - FROM NO.05 GUTENBERG ROAD, NEWCASTLE TO PRE-ARRANGED PICK UP POINTS WITHIN THE PROVINCE OF KWAZULU/NATAL AND RETURN ONLY.



LGKZNG13-2022-JUN

REGION: ALL

Applicant: □ TANSNAT COACHLINES (PTY)LTD ID NO. 2001/011994/07
Association: NOT AVAILABLE 3)

Existing Licence Holder: NOT APPLICABLE **ID NO.** NOT APPLICABLE 5)

Type of application: NEW OPERATING LICENCE

Vehicle Type: BUS 11) Region: AMAJUBA

2) Gazette Number: LGKZNG13-2022-JUN

Applicant Address: 4) PRIVATE BAG X6628 NEWCASTLE 2940

Existing Licence Holder Address: NOT APPLICABLE 6)

Operating Licence Number: NOTAVAILABLE

1 X 36+ (SEATED) + 0 (STANDING) 10)

KZPRERC2825254 - FROM NO.05 GUTENBERG ROAD, NEWCASTLE TO PRE-ARRANGED PICK UP POINTS WITHIN THE PROVINCE OF KWAZULU/NATAL AND RETURN ONLY.



REGION: ALL

LGKZNG13-2022-JUN

1) Application Number: APP0141727

Applicant: □ TANSNAT COACHLINES(PTY)LTD ID NO. 2001/011994/07
Association: NOT AVAILABLE 3)

Existing Licence Holder: NOT APPLICABLE **ID NO.** NOT APPLICABLE 5)

Type of application: NEW OPERATING LICENCE

Vehicle Type: BUS

11) Region: AMAJUBA

2) Gazette Number: LGKZNG13-2022-JUN

Applicant Address: 4) PRIVATE BAG X6628 NEWCASTLE 2940

Existing Licence Holder Address: NOT APPLICABLE 6)

Operating Licence Number: NOTAVAILABLE 8)

1 X 36+ (SEATED) + 0 (STANDING) 10)

KZPRERC2825254 - FROM NO.05 GUTENBERG ROAD, NEWCASTLE TO PRE-ARRANGED PICK UP POINTS WITHIN THE PROVINCE OF KWAZULU/NATAL AND RETURN ONLY.



REGION: ALL

LGKZNG13-2022-JUN

1) Application Number: APP0141728

Applicant: □ TANSNAT COACHLINES(PTY)LTD ID NO. 2001/011994/07
Association: NOT AVAILABLE 3)

Existing Licence Holder: NOT APPLICABLE **ID NO.** NOT APPLICABLE 5)

Type of application: NEW OPERATING LICENCE

Vehicle Type: BUS

11) Region: AMAJUBA

2) Gazette Number: LGKZNG13-2022-JUN

Applicant Address: 4) PRIVATE BAG X6628 NEWCASTLE 2940

Existing Licence Holder Address: NOT APPLICABLE 6)

Operating Licence Number: NOTAVAILABLE

1 X 36+ (SEATED) + 0 (STANDING) 10)

KZPRERC2825254 - FROM NO.05 GUTENBERG ROAD, NEWCASTLE TO PRE-ARRANGED PICK UP POINTS WITHIN THE PROVINCE OF KWAZULU/NATAL AND RETURN ONLY.



LGKZNG13-2022-JUN

REGION: ALL

1)	Application Number	: APP0141729
----	--------------------	--------------

Applicant: □ TANSNAT COACHLINES (PTY)LTD ID NO. 2001/011994/07
Association: NOT AVAILABLE 3)

Existing Licence Holder: NOT APPLICABLE **ID NO.** NOT APPLICABLE 5)

Type of application: NEW OPERATING LICENCE

Vehicle Type: BUS

11) Region: AMAJUBA

2) Gazette Number: LGKZNG13-2022-JUN

Applicant Address: 4) PRIVATE BAG X6628 NEWCASTLE 2940

Existing Licence Holder Address: NOT APPLICABLE 6)

Operating Licence Number: NOTAVAILABLE

1 X 36+ (SEATED) + 0 (STANDING) 10)

KZPRERC2825254 - FROM NO.05 GUTENBERG ROAD, NEWCASTLE TO PRE-ARRANGED PICK UP POINTS WITHIN THE PROVINCE OF KWAZULU/NATAL AND RETURN ONLY.



LGKZNG13-2022-JUN **REGION: ALL**

1) Application Number: APP0141730

Applicant: □ TANSNAT COACHLINES(PTY)LTD ID NO. 2001/011994/07
Association: NOT AVAILABLE 3)

Existing Licence Holder: NOT APPLICABLE **ID NO.** NOT APPLICABLE 5)

Type of application: NEW OPERATING LICENCE

Vehicle Type: BUS

11) Region: AMAJUBA

2) Gazette Number: LGKZNG13-2022-JUN

Applicant Address: 4) PRIVATE BAG X6628 NEWCASTLE 2940

Existing Licence Holder Address: NOT APPLICABLE 6)

Operating Licence Number: NOTAVAILABLE

1 X 36+ (SEATED) + 0 (STANDING) 10)

KZPRERC2825254 - FROM NO.05 GUTENBERG ROAD, NEWCASTLE TO PRE-ARRANGED PICK UP POINTS WITHIN THE PROVINCE OF KWAZULU/NATAL AND RETURN ONLY.



LGKZNG13-2022-JUN

REGION: ALL

Applicant: □ TANSNAT COACHLINES(PTY)LTD ID NO. 2001/011994/07
Association: NOT AVAILABLE 3)

Existing Licence Holder: NOT APPLICABLE **ID NO.** NOT APPLICABLE 5)

Type of application: NEW OPERATING LICENCE

Vehicle Type: BUS 11) Region: AMAJUBA

2)

4)

8)

Applicant Address: PRIVATE BAG X6628 NEWCASTLE 2940

Existing Licence Holder Address: NOT APPLICABLE 6)

Operating Licence Number: NOTAVAILABLE

Gazette Number: LGKZNG13-2022-JUN

1 X 36+ (SEATED) + 0 (STANDING) 10)

KZPRERC2825254 - FROM NO.05 GUTENBERG ROAD, NEWCASTLE TO PRE-ARRANGED PICK UP POINTS WITHIN THE PROVINCE OF KWAZULU/NATAL AND RETURN ONLY.



LGKZNG13-2022-JUN **REGION: ALL**

1) Application Number: APP0141734

Applicant: □ TANSNAT COACHLINES(PTY)LTD ID NO. 2001/011994/07
Association: NOT AVAILABLE 3)

Existing Licence Holder: NOT APPLICABLE **ID NO.** NOT APPLICABLE 5)

Type of application: NEW OPERATING LICENCE

Vehicle Type: BUS

11) Region: AMAJUBA

2) Gazette Number: LGKZNG13-2022-JUN

Applicant Address: 4) PRIVATE BAG X6628 NEWCASTLE 2940

Existing Licence Holder Address: NOT APPLICABLE 6)

Operating Licence Number: NOTAVAILABLE

1 X 36+ (SEATED) + 0 (STANDING) 10)

KZPRERC2825254 - FROM NO.05 GUTENBERG ROAD, NEWCASTLE TO PRE-ARRANGED PICK UP POINTS WITHIN THE PROVINCE OF KWAZULU/NATAL AND RETURN ONLY.



LGKZNG13-2022-JUN **REGION: ALL**

1) Application	Number: APP014173	5
----------------	-------------------	---

Applicant: □ TANSNAT COACHLINES (PTY)LTD ID NO. 2001/011994/07
Association: NOT AVAILABLE 3)

Existing Licence Holder: NOT APPLICABLE **ID NO.** NOT APPLICABLE 5)

Type of application: NEW OPERATING LICENCE

Vehicle Type: BUS

11) Region: AMAJUBA

2) Gazette Number: LGKZNG13-2022-JUN

Applicant Address: 4) PRIVATE BAG X6628 NEWCASTLE 2940

Existing Licence Holder Address: NOT APPLICABLE 6)

Operating Licence Number: NOTAVAILABLE

1 X 36+ (SEATED) + 0 (STANDING) 10)

KZPRERC2825254 - FROM NO.05 GUTENBERG ROAD, NEWCASTLE TO PRE-ARRANGED PICK UP POINTS WITHIN THE PROVINCE OF KWAZULU/NATAL AND RETURN ONLY.



GAZETTE LGKZNG13-2022-JUN

REGION: ALL

1	Application	Number:	APP0141736
---	-------------	---------	------------

Applicant: □ TANSNAT COACHLINES (PTY)LTD ID NO. 2001/011994/07
Association: NOT AVAILABLE 3)

Existing Licence Holder: NOT APPLICABLE **ID NO.** NOT APPLICABLE 5)

Type of application: NEW OPERATING LICENCE

Vehicle Type: BUS

11) Region: AMAJUBA

2) Gazette Number: LGKZNG13-2022-JUN

Applicant Address: 4) PRIVATE BAG X6628 NEWCASTLE 2940

Existing Licence Holder Address: NOT APPLICABLE 6)

Operating Licence Number: NOTAVAILABLE

1 X 36+ (SEATED) + 0 (STANDING) 10)

KZPRERC2825254 - FROM NO.05 GUTENBERG ROAD, NEWCASTLE TO PRE-ARRANGED PICK UP POINTS WITHIN THE PROVINCE OF KWAZULU/NATAL AND RETURN ONLY.



LGKZNG13-2022-JUN

REGION: ALL

1) Application	Number:	APP0141738
----------------	---------	------------

Applicant: □ TANSNAT COACHLINES (PTY)LTD ID NO. 2001/011994/07
Association: NOT AVAILABLE 3)

Existing Licence Holder: NOT APPLICABLE **ID NO.** NOT APPLICABLE 5)

Type of application: NEW OPERATING LICENCE

Vehicle Type: BUS

11) Region: AMAJUBA

2) Gazette Number: LGKZNG13-2022-JUN

Applicant Address: 4) PRIVATE BAG X6628 NEWCASTLE 2940

Existing Licence Holder Address: NOT APPLICABLE 6)

Operating Licence Number: NOTAVAILABLE

1 X 36+ (SEATED) + 0 (STANDING) 10)

KZPRERC2825254 - FROM NO.05 GUTENBERG ROAD, NEWCASTLE TO PRE-ARRANGED PICK UP POINTS WITHIN THE PROVINCE OF KWAZULU/NATAL AND RETURN ONLY.



LGKZNG13-2022-JUN **REGION: ALL**

Applicant: □ TANSNAT COACHLINES (PTY)LTD ID NO. 2001/011994/07
Association: NOT AVAILABLE 3)

Existing Licence Holder: NOT APPLICABLE **ID NO.** NOT APPLICABLE 5)

Type of application: NEW OPERATING LICENCE

Vehicle Type: BUS 11) Region: AMAJUBA

2) Gazette Number: LGKZNG13-2022-JUN

Applicant Address: 4) PRIVATE BAG X6628 NEWCASTLE 2940

Existing Licence Holder Address: NOT APPLICABLE 6)

Operating Licence Number: NOTAVAILABLE 8)

1 X 36+ (SEATED) + 0 (STANDING) 10)

KZPRERC2825254 - FROM NO.05 GUTENBERG ROAD, NEWCASTLE TO PRE-ARRANGED PICK UP POINTS WITHIN THE PROVINCE OF KWAZULU/NATAL AND RETURN ONLY.



REGION: ALL

LGKZNG13-2022-JUN

Applicant: □ TANSNAT COACHLINES (PTY)LTD ID NO. 2001/011994/07
Association: NOT AVAILABLE 3)

Existing Licence Holder: NOT APPLICABLE **ID NO.** NOT APPLICABLE 5)

Type of application: NEW OPERATING LICENCE

Vehicle Type: BUS

11) Region: AMAJUBA

2) Gazette Number: LGKZNG13-2022-JUN

Applicant Address: 4) PRIVATE BAG X6628 NEWCASTLE 2940

Existing Licence Holder Address: NOT APPLICABLE 6)

Operating Licence Number: NOTAVAILABLE 8)

1 X 36+ (SEATED) + 0 (STANDING) 10)

KZPRERC2825254 - FROM NO.05 GUTENBERG ROAD, NEWCASTLE TO PRE-ARRANGED PICK UP POINTS WITHIN THE PROVINCE OF KWAZULU/NATAL AND RETURN ONLY.



REGION: ALL

LGKZNG13-2022-JUN

Applicant: □ TANSNAT COACHLINES (PTY)LTD ID NO. 2001/011994/07
Association: NOT AVAILABLE 3)

Existing Licence Holder: NOT APPLICABLE **ID NO.** NOT APPLICABLE 5)

Type of application: NEW OPERATING LICENCE

Vehicle Type: BUS 11) Region: AMAJUBA

2) Gazette Number: LGKZNG13-2022-JUN

Applicant Address: 4) PRIVATE BAG X6628 NEWCASTLE 2940

Existing Licence Holder Address: NOT APPLICABLE 6)

Operating Licence Number: NOTAVAILABLE

1 X 36+ (SEATED) + 0 (STANDING) 10)

KZPRERC2825254 - FROM NO.05 GUTENBERG ROAD, NEWCASTLE TO PRE-ARRANGED PICK UP POINTS WITHIN THE PROVINCE OF KWAZULU/NATAL AND RETURN ONLY.



LGKZNG13-2022-JUN **REGION: ALL**

1) Application Number: APP0141742

Applicant: □ TANSNAT COACHLINES(PTY)LTD ID NO. 2001/011994/07
Association: NOT AVAILABLE 3)

Existing Licence Holder: NOT APPLICABLE **ID NO.** NOT APPLICABLE 5)

Type of application: NEW OPERATING LICENCE

Vehicle Type: BUS

11) Region: AMAJUBA

2) Gazette Number: LGKZNG13-2022-JUN

Applicant Address: 4) PRIVATE BAG X6628 NEWCASTLE 2940

Existing Licence Holder Address: NOT APPLICABLE 6)

Operating Licence Number: NOTAVAILABLE

1 X 36+ (SEATED) + 0 (STANDING) 10)

KZPRERC2825254 - FROM NO.05 GUTENBERG ROAD, NEWCASTLE TO PRE-ARRANGED PICK UP POINTS WITHIN THE PROVINCE OF KWAZULU/NATAL AND RETURN ONLY.



LGKZNG13-2022-JUN **REGION: ALL**

Application Number: APP0141743 1)

Applicant: EC MTOLO 3) ID NO. 6009090898086

Association: RICHMOND TAXI OWNERS ASSOCIATIONS

Existing Licence Holder: BS MTOLO 5)

ID NO. 5806305313087

Gazette Number: LGKZNG13-2022-JUN 2)

Applicant Address: 4) P O BOX 140 RICHMOND 3780

Existing Licence Holder Address: P O BOX 140 6)

RICHMOND KWAZULU-NATAL

3780

7) Type of application: DECEASED TRANSFER

Vehicle Type: MINIBUS 9)

Region: UMGUNGUNDLOVU 11)

Operating Licence Number: LGKZN0403002273

10) 1 X 15 (SEATED) + 0 (STANDING)

2206A02206A000051079 - RICHMOND TO ESTON 12.1

FROM RICHMOND RAK NO.2 - NELSON STREET (KPX0023)ROUTE:PASSING NELSON STREET, CHILLEY STREET, SHEPSTONE STREET, MR, P24,P21 TO

FROM RICHMOND RAK NO.2 - NELSON STREET (KPX0023)HOUTE:PASSING NELSON STREET, CHILLEY STREET, SHEPSTONE STREET, MB, P24,P21 TO ESTON RANK OFF P489 (KPX0022)ROUTE - PASSING: P21, P24, MR5, SHEPSTONE STREET, CHILLEY STREET, NELSON STREET TO RICHMOND RANK NO. 2 NELSON STREET (KPX0023).

12.2 2206A02100H310051081 - RICHMOND TO PIETERMARITZBURG

FROM RICHMOND RANK NO.2 NELSON STREET(KPX0023), CHILLEY STREET, DURBAN ROAD, MR5, REGGIE HADEBE(RICHMOND)ROAD, ALEXANDRA

ROAD, COLLEGE ROAD, WEST STREET, LANGALIBALELE (LONGMARKET) STREET, CHURCH STREET, BOSHOFF STREET TO PROFESSOR NYEMBEZI (SYMMONS) CENTRE TAX TERMIANL (KPC0093) FROM:PROFESSOR NYEMBEZI (SYMMONS)CENTRE TAXI TERMINAL(KPC0093), PIETERMARITZ, CHIEF ALBERT LUTHULI (COMMERCIAL) STREET, ALEXANDRA ROAD, REGGIE HADEBE (RICHMOND) ROAD, MR5, DURBAN ROAD, CHILLEY STREET, NELSON STREET TO RICHMOND RANK NO2? NELSON (KPX0023).

12.3 2100l921004R10051082 - RICHMOND TO DURBAN

INBOUND: FROM RICHMOND RANK NO. 2, NELSON STREET (KPX0023), CHILLEY STREET, DURBAN ROAD, MR5, P338,N3..

ALTERNATIVE ROUTE: NELSON STREET, CHILLEY STREET, SHEPTSONE STREET, MB, P338, M13,OLD MIAN ROAD, CROMPTON ROAD, M13, N3.

. DURBAN TO RICHMOND OUTBOUND: FROM DURBAN, N3, P338 ,MR5 ,DURBAN ROAD, CHILLEY STREET, NELSON STREET.

RESTRICTIONS: ONLY DROPPING-OFF OF PASSENGERS IS PERMITTED IN PINETOWN, PICKING-UP OF PASSENGERS IS NOT PERMITTED.

12.4 2206A02206A000051086 - PHATHENI TO RICHMOND

INBOUND FROM PHATHENI TO RICHMOND RANK NO 2-NELSON STREET (KPX0023), D59, MR5, SHEPSTONE STREET, CHILLEY STREET, NELSON

OUTBOUND FROM RICHMOND RANK NO. 2-NELSON STREET (KPX0023), NELSON STREET, CHILLEY STREET, SHEPSTONE STREET, MFs, D59 TO PHATHENI.

12.5 2206A02206A000051088 - NHLAZUKA TO RICHMOND

FROM NHLAZUKA, D274,MR5, SHEPSTONE STREET, CHILLEY STREET, NELSON STREET TO RICHMOND RANK NO2-NELSON STREET (KPX0023)

FROM: RICHMOND RANK NO.2-NELSON STREET (KPX0023), CHILLEY STREET, SHEPSTONE STREET, MF6, D274 TO NHLAZUKA

12.6 2206A021008Q10144132 - RICHMOND TO IXOPO.

FROM RICHMOND RANK NO2-NELSON (KPX0023) ROUTEVIA NELSON, CHILLEY, SHEPSTONE, MR6 TO IXOPO.

OUTBOUND: FROM IXOPO ROUTE VIA MR5, SHEPSTONE, CHILLEY, NELSON TO RICHMOND RANK NO.NELSON (KPX0023)

2206A02206A000051083 - GENGESHE TO RICHMOND. 12.7

INBOUND

FROM: GENGESHE ROUTE - PASSING: D684, P121, MR5, SHEPSTONE STREET TO RICHMOND RANK NO.1 SHEPSTONE STREET (KPX0024).

FROM: RICHMOND RANK NO.1 SHEPSTONE STREET (KPX0024) ROUTE - PASSING: SHEPSTONE STREET, MF6, P121, D684 TO GENGESHE.

12.8 2206A02206A000051085 - NDALENI TO RICHMOND

INBOLIND FROM: NDALENLEDGE - PASSING: D1229, SHEPSTONE STREET TO RICHMOND BANK NO. 1-SHEPSTONE STREET (KPX0024).

FROM: RICHMOND RANK NO. 1-SHEPSTONE STREET (KPX0024) ROUTE - PASSING: SHEPSTONE STREET, DI 229 TO NDALENI

2206A02206A000051080 - MASANGAZANE TO RICHMOND. 12.9

INBOUND: FROM MASANGAZANE - P121/D388 (KPX0025) ROUTE PASSING, P121, SHEPSTONE

TO RICHMOND RANK NO.1-OFF SHEPSTONE STREET (KPX0023).

OUTBOUND: FROM RICHMOND RANK NO.1-OFF SHEPSTONE STREET (KPX0023) ROUTE PASSING SHEPSTONE, P121 TO MASANGAZANE - P121/D388 (KPX0025).



GAZETTE LGKZNG13-2022-JUN

REGION: ALL

12.10	2206A02206A000051087 - SIMOZOMENI TO RICHMOND.
	INBOUND: FROM SIMOZOMENI ROUTE - PASSING D1230, D1229, SHEPSTONE STREET TO RICHMOND RANK NO.1-SHEPSTONE STREET (KPX0024).
	OUTBOUND: FROM RICHMOND RANK NO.1-SHEPSTONE STREET (KPX0024) ROUTE - PASSING: SHEPSTONE STREET, D1229, D1231, D1230 TO SIMOZOMENI.
12.11	2206A02206A000051084 - MAGODA TO RICHMOND.
	INBOUND: FROM MAGODA ROUTE - PASSING: D1231, D1229, SHEPSTONE STREET TO RICHMOND RANK NO.1 SHEPSTONE STREET (KPX0024).
	OLITROLIND: EDOM DICHMOND DANK NO 1 SHEDSTONE STDEET (KDV0024) DOLITE DASSING: SHEDSTONE STDEET, 1929, D1221 TO MACODA



LGKZNG13-2022-JUN

REGION: ALL

Application Number: APP0141744 1)

Applicant: D NGCOBO 3) ID NO. 9008025337084

Association: EDENDALE ESIGODINI TAXI ASSOCIATION

Existing Licence Holder: MA ZONDI ID NO. 7703175482084 5)

Gazette Number: LGKZNG13-2022-JUN 2)

Applicant Address: 4) 7 MCALISTER AVENUE PIETERMARITZBURG 3201

Existing Licence Holder Address: P.O. BOX 568 6)

EDENDALE PIETERMARITZBURG KWA ZULU-NATAL

Type of application: NORMAL TRANSFER 7)

Vehicle Type: MINIBUS 9) 11) Region: UMGUNGUNDLOVU

- Operating Licence Number: LGKZN0403000424 8)
- 1 X 15 (SEATED) + 0 (STANDING) 10)

12.1 2202GR2100H300049114 - ESIGODINI TO PIETERMARITZBURG

ESIGODINI ROUTE
FROM ESIGODINI TERMINUS THROUGH GEORGETOWN ROAD 6 TO MUNICIPAL ROAD 7 INTO EDENDALE ROAD RIGHT INTO LONGMARKET STREET
LEFT INTO RETIEF STREET TO DESTINATION AT RETEIF STREET TERMINAL.
FROM DESTINATION ALONG PIETERMARITZ STREET LEFT INTO WEST STREET RIGHT INTO LOOP STREET LEFT INTO EDENDALE ROAD TO MUNICIPAL
ROAD 7 THROUGH GEORGETOWN ROAD 6 TO ESIGODENI TERMINUS.

12.2 22069B2100H300049115 - EDENDALE TO PIETERMARITZBURG

EDENDALE ROUTE
FROM GEORGETOWN LIBRARY TERMINUS THROUGH GEORGETOWN ROAD 6 TO MUNICIPAL ROAD 7 TO EDENDALE ROAD. RIGHT INTO LONGMARKET
STREET LEFT AT RETIEF STREET LEFT AT PIETERMARITZ STREET TO DESTINATION AT ASMALLS CAR PARK SITE OFF PIETERMARITZ STREET. FROM
DESTINATION ALONG PIETERMARITZ STREET LEFT INTO WEST STREET. RIGHT INTO LOOP STREET LEFT INTO EDENDALE TO MUNICIPAL ROAD?
THROUGH GEORGETOWN ROAD 6 TO ORIGIN AT GEORGETOWN LIBRARY TERMINUS.

2206952100H300049117 - EDENDALE TO PIETERMARITZBURG

ENHLAZATSHE ROUTE

FROM TERMINUS AT ENHLAZATSHE THROUGH GEORGETOWN ROAD5 TO MUNICIPAL ROAD7 LEFT INTO EDENDALE ROAD RIGHT AT LONGMARKET STREET LEFT AT RETIEF STREET LEFT AT PIETERMARITZ STREET TO DESTINATION POINT AT ASMALLS CAR PARK OFF PIETERMARITZ STREET. FROM DESTINATION ALONG PIETERMARITZ STREET LEFT INTO WEST STREET RIGHT AT LOOP STREET LEFT AT EDENDALE ROAD TO MUNICIPAL ROAD THROUGH GEORGETOWN ROAD 5 TO ENHLAZATSHE TERMINUS.

12.4 2206952100H300049113 - SMERO TO PIETERMARITZBURG

SMEHO HOUTE
FROM SMERO TERMINUS AT WATERWORKS THROUGH GEORGETOWN ROADS,9, 8, 6 TURN RIGHT TO MUNICIPAL ROAD7 TO EDENDALE ROAD RIGHT
AT LONGMARKET STREET LEFT AT RETIEF STREET LEFT AT PIETERMARITZ STREET TO DESTINATION AT ASMAL'S CAR PARK OFF PIETERMARITZ
STREET FROM DESTINATION ALONG PIETERMARITZ STREET LEFT INTO WEST STREET HOUTE TO STREET LEFT INTO EDENDALE ROAD TO
MUNICIPAL ROAD7 GEORGETOWN ROADS 6, 8, & 9 TO SMERO TERMINUS AT WATERWORKS.



LGKZNG13-2022-JUN

REGION: ALL Application Number: APP0141746 Gazette Number: LGKZNG13-2022-JUN 1) 2) Applicant: EC MTOLO Applicant Address: 3) 4) ID NO. 6009090898086 P O BOX 140 RICHMOND Association: RICHMOND TAXI OWNERS ASSOCIATIONS 3780 Existing Licence Holder Address: P O BOX 140 Existing Licence Holder: BS MTOLO 5) 6) ID NO. 5806305313087 RICHMOND KWAZULU-NATAL 3780 7) Type of application: RENEWAL AND DECEASED TRANSFER Operating Licence Number: LGKZN0403000298 Vehicle Type: MINIBUS 10) 1 X 15 (SEATED) + 0 (STANDING) 9) Region: UMGUNGUNDLOVU 11) 2206A02206A000051079 - RICHMOND TO ESTON 12.1 INBOUND: FROM RICHMOND RAK NO.2 - NELSON STREET (KPX0023)ROUTE:PASSING NELSON STREET, CHILLEY STREET, SHEPSTONE STREET, MR, P24,P21 TO FROM RICHMOND RAK NO.2 - NELSON STREET (KPX0023)HOUTE:PASSING NELSON STREET, CHILLEY STREET, SHEPSTONE STREET, MB, P24,P21 TO ESTON RANK OFF P489 (KPX0022)ROUTE - PASSING: P21, P24, MR5, SHEPSTONE STREET, CHILLEY STREET, NELSON STREET TO RICHMOND RANK NO. 2 NELSON STREET (KPX0023). 12.2 2206A02100H310051081 - RICHMOND TO PIETERMARITZBURG FROM RICHMOND RANK NO.2 NELSON STREET(KPX0023), CHILLEY STREET, DURBAN ROAD, MR5, REGGIE HADEBE(RICHMOND)ROAD, ALEXANDRA ROAD, COLLEGE ROAD, WEST STREET, LANGALIBALELE (LONGMARKET) STREET, CHURCH STREET, BOSHOFF STREET TO PROFESSOR NYEMBEZI (SYMMONS) CENTRE TAX TERMIANL (KPC0093) FROM:PROFESSOR NYEMBEZI (SYMMONS)CENTRE TAXI TERMINAL(KPC0093), PIETERMARITZ, CHIEF ALBERT LUTHULI (COMMERCIAL) STREET, ALEXANDRA ROAD, REGGIE HADEBE (RICHMOND) ROAD, MR5, DURBAN ROAD, CHILLEY STREET, NELSON STREET TO RICHMOND RANK NO2? NELSON (KPX0023). 12.3 2100I921004R10051082 - RICHMOND TO DURBAN INBOUND: FROM RICHMOND RANK NO. 2, NELSON STREET (KPX0023), CHILLEY STREET, DURBAN ROAD, MR5, P338,N3.. ALTERNATIVE ROUTE: NELSON STREET, CHILLEY STREET, SHEPTSONE STREET, MB, P338, M13,OLD MIAN ROAD, CROMPTON ROAD, M13, N3. . DURBAN TO RICHMOND OUTBOUND: FROM DURBAN, N3, P338 ,MR5 ,DURBAN ROAD, CHILLEY STREET, NELSON STREET. RESTRICTIONS: ONLY DROPPING-OFF OF PASSENGERS IS PERMITTED IN PINETOWN, PICKING-UP OF PASSENGERS IS NOT PERMITTED. 12.4 2206A02206A000051086 - PHATHENI TO RICHMOND INBOUND FROM PHATHENI TO RICHMOND RANK NO 2-NELSON STREET (KPX0023), D59, MR5, SHEPSTONE STREET, CHILLEY STREET, NELSON OUTBOUND FROM RICHMOND RANK NO. 2-NELSON STREET (KPX0023), NELSON STREET, CHILLEY STREET, SHEPSTONE STREET, MFs, D59 TO PHATHENI. 12.5 2206A02206A000051088 - NHLAZUKA TO RICHMOND FROM NHLAZUKA, D274,MR5, SHEPSTONE STREET, CHILLEY STREET, NELSON STREET TO RICHMOND RANK NO2-NELSON STREET (KPX0023) FROM: RICHMOND RANK NO.2-NELSON STREET (KPX0023), CHILLEY STREET, SHEPSTONE STREET, Mr6, D274 TO NHLAZUKA. 12.6 2206A02206A000051083 - GENGESHE TO RICHMOND. INBOUND FROM: GENGESHE ROUTE - PASSING: D684, P121, MR5, SHEPSTONE STREET TO RICHMOND RANK NO.1 SHEPSTONE STREET (KPX0024). FROM: RICHMOND RANK NO.1 SHEPSTONE STREET (KPX0024) ROUTE - PASSING; SHEPSTONE STREET, MF6, P121, D684 TO GENGESHE 12.7 2206A02206A000051085 - NDALENI TO RICHMOND INBOUND FROM: NDALENI ROUTE - PASSING: D1229, SHEPSTONE STREET TO RICHMOND RANK NO. 1-SHEPSTONE STREET (KPX0024). OUTBOUND FROM: RICHMOND RANK NO. 1-SHEPSTONE STREET (KPX0024) ROUTE - PASSING: SHEPSTONE STREET, D1229 TO NDALENI. 12.8 2206A02206A000051080 - MASANGAZANE TO RICHMOND. INBOUND: FROM MASANGAZANE – P121/D388 (KPX0025) ROUTE PASSING, P121, SHEPSTONE TO RICHMOND RANK NO.1-OFF SHEPSTONE STREET (KPX0023). OUTBOUND: FROM RICHMOND RANK NO.1-OFF SHEPSTONE STREET (KPX0023) ROUTE PASSING SHEPSTONE, P121 TO MASANGAZANE - P121/D388 2206A02206A000051087 - SIMOZOMENI TO RICHMOND. 12.9 INBOUND: FROM SIMOZOMENI ROUTE - PASSING D1230, D1229, SHEPSTONE STREET TO RICHMOND RANK NO.1-SHEPSTONE STREET (KPX0024).

OUTBOUND: FROM RICHMOND RANK NO.1-SHEPSTONE STREET (KPX0024) ROUTE - PASSING: SHEPSTONE STREET, D1229, D1231, D1230 TO



LGKZNG13-2022-JUN REGION: ALL

| 12.10 | 2206A02206A000051084 - MAGODA TO RICHMOND.

INBOUND: FROM MAGODA ROUTE - PASSING: D1231, D1229, SHEPSTONE STREET TO RICHMOND RANK NO.1 SHEPSTONE STREET (KPX0024).

OUTBOUND: FROM RICHMOND RANK NO.1 SHEPSTONE STREET (KPX0024) ROUTE PASSING: SHEPSTONE STREET, D1229, D1231 TO MAGODA.



LGKZNG13-2022-JUN **REGION: ALL**

1) Application Number: APP0141752

Applicant: NM HLUBI ID NO. 9802170152086 Association: NOT AVAILABLE 3)

Existing Licence Holder: NOT APPLICABLE ID NO. NOT APPLICABLE 5)

Type of application: NEW OPERATING LICENCE

Vehicle Type: MOTORCAR

11) Region: UTHUKELA

Applicant Address: 497 JABAVU LOCATION STEADVILLE 3370

2)

4)

8)

Existing Licence Holder Address: NOT APPLICABLE 6)

Operating Licence Number: NOTAVAILABLE

Gazette Number: LGKZNG13-2022-JUN

1 X 4 (SEATED) + 0 (STANDING) 10)

12.1 KZPRERC2872441 - FROM 497 JABAVU LOCATION, STEADVILLE LADYSMITH TO POINTS WITHIN 50KM RADIUS AND RETURN.



TO VERULAM TAXI RANK ON THE SAME ROUTE.

12.7

12.8

GAZETTE

LGKZNG13-2022-JUN

REGION: ALL

Application Number: APP0141753 Gazette Number: LGKZNG13-2022-JUN 1) 2) Applicant: SS SIBEKO Applicant Address 4) 3) ID NO 8505255830085 LOT 2247 POTATO RD Association: ZAMUKULUNGISA-NDWEDWE TAXI OWNERS ASS. WATERLOO 4319 Existing Licence Holder: TM SIBEKO 6) **Existing Licence Holder Address:** 5) ID NO. 5901017070081 **BOX 51** JEPPESTOWN **JOHANNESBURG** GAUTENG 2001 Type of application: DECEASED TRANSFER AND NEW OPERATING 7) 8) Operating Licence Number: LKNKZN0146029 LICENCE Vehicle Type: MINIBUS TAXI 1 X 9-16 (SEATED) + 0 (STANDING) 9) 10) Region: GREATER NORTH 11) 2206U22206U200047626 - VERULAM TO CANELANDS
FROM IRELAND STREET TAXI RANK, PROCEED TO ROBOT AT MOSS STREET, TURN RIGHT INTO MOSS STREET, AT THE FOPURWAY STOP, TURN RIGH
INTO SHALIMAR ROAD, TURN LEFT INTO CEMETARY ROAD, LEFT PI00, LEFT NEW GLASGLOW ROAD BECOMING LARSON ROAD, LEFT INTO DUIKER
ROAD, LEFT INTO NYALA ROAD, RIGHT INTO LARSON ROAD, BECOMING NEW GLASGLOW ROAD, LEFT PI00, LEFT INTO STATION PARK ROAD, TURN AROUND, AND BACK TO P100 AND RETURN TO VERULAM TAXI RANK ON THE SAME ROUTE. OH FROM IRELAND STREET TAXI RANK PROCEED TO BP GARAGE, TURN RIGHT INTO INANDA ROAD, AT ROBOT TURN RIGHT INTO R02, TURN LEFT INTO P100, TURN LEFT INTO NEW GLASGLOW ROAD BECOMING LARSON ROAD, TURN LEFT INTO DUIKER ROAD, TURN LEFT INTO NOAD BECOMING NEW GLASGLOW ROAD, TURN LEFT INTO DUIKER ROAD, TURN STATION ROAD, TURN AROUND ON STATION PARK ROAD BACK TO P100 AND RETURN TO VERULAM TAXI RANK ON THE SAME ROUTE. 12.2 2206U22206U200047627 - VERULAM - NDWEDWE MISSION FROM IRELAND STREET TAXI RANK PROCEED TO ROBOT, TURN RIGHT INTO MOSS STREET, AT THE FOURWAY STOP TURN RIGHT INTO SHALIMAR ROAD, TURN LEFT AT CEMETARY ROAD, TURN LEFT AT 1800, PASS CANELANDS, COTTONLANDS, NDWEDWE COURT, NDWEDWE TAXI RANK, TURN LEFT D1514, TURN AROUND AT D1570 AND RETURN TO VERLAM ON THE SAME ROUTE.

OR FROM IRELAND STREET TAXI RANK PROCEED TOWARDS BP GARAGE, TURN RIGHT INTO INANDA ROAD, TURN RIGHT INTO PI02, TURN LEFT AT PI00, PASS CANELANDS, COTTONLANDS, NDWEDWE COURT, NDWEDWE TAXI RANK, TURN LEFT DI514, TURN AROUND AT DI570, AND RETURN TO VERULAM TAXI RANK ON THE SAME ROUTE. 12.3 2206U22206LS00047628 - NDWEDWE TO DURBAN FROM NDWEDWE MISSION ON D1514, TURN RIGHT INTO P100, PROCEED STRAIGHT, PASS NDWEDWE TAXI RANK, NDWEDWE COURT, COTTONLANDS, CANELANDS, TURN RIGHT INTO CEMETARY ROAD BECOMING SHALIMAR ROAD, TURN LEFT, PASS MOSS STREET, TURN LEFT INTO IRELAND STREET, TURN ARGUNDA AT THE RANK AND PROCEED STRAIGHT ON IRELAND STREET, TURN RIGHT INTO INANDA ROAD, TURN LEFT ROZ, JOINING MAI EITHER TURN LEFT INTO N2 SOUTHBOUND, LEFT NORTH COAST ROAD BECOMING UMGENI ROAD, TURN RIGHT LEOPOLD STREET, TURN LEFT GREY STREET, TURN RIGHT PRINCE EDWARD STREET AND RANK
ALTERNATIVE
FROM M41, TURN LEFT M4, JOINING STANGER STREET, TURN RIGHT INTO ORDINANCE ROAD, TURN LEFT INTO GREY STREET, TURN RIGHT INTO
FRINCE EDWARD STREET AND RANK3.2.FROM NDWEDWE MISSION ON D1514, TURN LEFT P100, PROCEED STRAIGHT TO NDWEDWE TAXI RANK,
NDWEDWE COURT, COTTONLANDS, CANELANDS, TURN RIGHT INTO CEMETARY ROAD BECOMING SHALIMAR ROAD, TURN LEFT INTO MOSS STREET,
TURN LEFT INTO IRELAND STREET, TURN AROUND AT THE RANK AND PROCEED STRAIGHT ON IRELAND STREET, JOINING OLD MAIN ROAD (M27), RIGHT M4 AND FROM M4 SAME AS 3.1. 12.4 2206U22202H100047629 - VERULAM TO TONGAAT ZEROUZEZZEZIONO TOZE TAXI RANK PROCEED TO ROBOT AT MOSSS STREET, TURN RIGHT INTO MOSS STREET AT FOUR WAY STOP, TURN RIGHT INTO SHALIMAR BECOMING CEMETARY ROAD, TURN RIGHT INTO PI00, TURN LEFT INTO R102, PROCEED TO TONGAAT, TURN LEFT TO MARKET LANE TO TONGAAT TAXI RANK AND RETURN VIA THE SAME ROUTE.
FROM IRELAND TAXI RANK PROCEED STRAIGHT UP TO BP GARAGE, TURN RIGHT INTO INANDA ROAD, AT THE ROBOT, TURN RIGHT INTO \$\mathbb{R}\text{0} 2 AND PROCEED TO TONGAAT, LEFT INTO MARKET LANE TO TONGAAT TAXI RANK AND RETURN VIA THE SAME ROUTE 2206U222027Q10047630 - VERULAM TO STANGER
5.1. FROM IRELAND STREET TAXI RANK PROCEED TO ROBOTS AT MOSS STREET, TURN RIGHT INTO MOSS STREET AT FOUR WAY STOP, TURN RIGHT SHALIMAR ROAD, JOINING CEMETARY ROAD, TURN RIGHT INTO P100, TURN LEFT R102, TURN LEFT INTO CHIEF ALBERT LUTHULI STREET, TURN RIGHT INTO BALCOM STREET AND RANK AT MARKET PLAZA AND RETURN VIA THE SAME AS ABOVE
5.2.FROM IRELAND STREET TAXI RANK PROCEED TOWARDS BP GARAGE, TURN RIGHT INTO INANDA ROAD, TURN RIGHT R102, FROM R102 SAME AS 5.1.5.3.FROM IRELAND STREET TAXI RANK PROCEED STRAIGHT TOWARDS BP GARAGE, JOINING OLD MIAN ROAD (M27), TURN LEFT N2, TURN LEFT R74, TURN LEFT INTO KING GEORGE ROAD, TURN LEFT K/MARKET PLAZA RANK AND RETURN ON THE SAME ROUTE 12.5 126 2206U2239OWS00047632 - VERULAM TO HAZELMERE 2200022394W300047632 - VENOLAWI 10 IARZELWENE
FROM IRELAND STREET TAXI RANK PROCEED TO ROBOT AT MOSS STREET, TURN RIGHT INTO MOSS STREET, AT FOURWAY STOP, TURN RIGHT INTO
SHALIMAR ROAD, TURN LEFT INTO CEMETARY ROAD, TURN LEFT INTO P100, TURN LEFT INTO NEW GLASGOW ROAD BECOMING LARSON ROAD
(P530), JOINING P239, TURN AROUND AT THE DAM'S GATE AND RETURN TO VERULAM TAXI RANK ON THE SAME ROUTE OR
FROM IRELAND STREET TAXI RANK PROCEED TO BP GARAGE, TURN RIGHT INTO INANDA ROAD, AT THE ROBOT TURN RIGHT INTO R02, TURN LEFT INTO P100, TURN LEFT INTO NEW GLASGOW ROAD BECOMING LARSON ROAD (P530), JOINING P239, TURN AROUND AT THE DAM'S GATE AND RETURN

2206U22206U20047633 - VERULAM TO MORELAND
FROM IRELAND STREET TAXI RANK PROCEED TO ROBOT AT MOSS STREET, TURN RIGHT INTO MOSS STREET, AT FOUR WAY STOP, TURN RIGHT INTO
SHALIMAR ROAD JOINING CEMETARY ROAD, TURN RIGHT P100, STRAIGHT TO JOIN WICK STREET (P99), PASSING BARRS FLAT, UMDLOTI SCHOOL,
TURN AROUND AT D575 AND RETURN TO VERULAM TAXI RANK ON THE SAME ROUTE.
FROM IRELAND STREET TAXI RANK PROCEED STRAIGHT TO BP GARAGE, TURN RIGHT INTO INANDA ROAD, TURN RIGHT INTO MICK STREET (P99), PASSING BARRS FLAT, UMDLOTI SCHOOL, TURN AROUND AT D575 AND RETURN TO VERULAM TAXI RANK ON THE SAME ROUTE.

2206U22206U220047635 - VERULAM TO COTTONLANDS
FROM IRELAND STREET TAXI RANK PROCEED TO THE ROBOT AT MOSS STREET, TURN RIGHT INTO MOSS STREET, AT FOUR WAY STOP TURN RIGHT
INTO SHALIMAR ROAD, TURN LEFT INTO CEMETARY ROAD, TURN LEFT P100, TURN LEFT L368 AND RETURN TO VERULAM TAXI RANK ON THE SAME
ROUTEFROM IRELAND STREET TAXI RANK PROCEED STRAIGHT TO BP GARAGE, TURN RIGHT INTO INANDA ROAD, TURN RIGHT R02, TURN LEFT
P100, TURN LEFT L368 AND RETURN TO VERULAM TAXI RANK ON THE SAME ROUTE.



GAZETTE LGKZNG13-2022-JUN

REGION: ALL

12.9 2206U22206U200047638 - VERULAM - RIVERVIEW
FROM IRELAND STREET TAXI RANK PROCEED TO ROBOT AT MOSS STREET, TURN RIGHT INTO MOSS STREET, TURN RIGHT INTO RUSSOM STREET,
JOINING MISSION ROAD, PASS UMHLOTI HEIGHTS, MISSION ROAD BECOMING ESTUARY DRIVE, TURN LEFT INTO RUSSOM STREET, TURN LEFT INTO
MOSS STREET, TURN LEFT INTO IRELAND STREET AND RANK AT THE VERULAM TAXI RANK.

12.10

2206U22206U200047639 - VERULAM TO NDWEDWE / INTAPHUKA / SMAMANE
FROM IRELAND STREET TAXI RANK PROCEED TO ROBOT AT MOSS STREET, TURN RIGHT INTO MOSS STREET, AT FOUR WAY STOP TURN RIGHT INTO
SHALIMAR ROAD, TURN LEFT INTO CEMETARY ROAD, TURN LEFT P100, TURN LEFT EITHER AT D1601, D1574 (ANOTHER LEFT AT D1600) AND D1600 TO
JOIN D1515, TURN RIGHT INTO P713, TURN LEFT P100, TURN AROUND AT THE NDWEDWE TAXI RANK ON P100, PROCEED ON P100 AND TURN RIGHT
INTO CEMETARY ROAD, JOINING SHALIMAR ROAD, TURN LEFT INTO MOSS STREET, TURN LEFT INTO IRELAND STREET AND RANK AT THE VERULAM
TAXI RANK.

ENOUGH 1515 AND CTREET TAXI RANK CROSSES CONTINUED.

FROM IRELAND STREET TAXI RANK PROCEED STRAIGHT UP TO BP GARAGE, TURN RIGHT INTO INANDA ROAD, TURN RIGHT RI02, TURN LEFT P100, TURN LEFT EITHER AT D1601, D1574, ANOTHER LEFT AT D1600 AND D1600 TO JOIN D1515, TURN RIGHT P713, TURN AROUND AT THE NOWEDWE TAXI RANK ON P100, PROCEED ON P100 AND TURN RIGHT R102, TURN LEFT INTO INANDA ROAD, TURN LEFT INTO IRELAND STREET TAXI RANK AND RANK AT THE VERULAM TAXI RANK.

12.11

2206U22206U800047640 - NDWEDWE TO UMHLANGA ROCKS
FROM NDWEDWE TAXI RANK PROCEED STRAIGHT ON P100, PASSING MAVELA, COTTONLANDS, CANELANDS, TURN RIGHT CEMETARY ROAD, JOINING
SHALIMAR ROAD, TURN LEFT INTO MOSS STREET, TURN RIGHT INTO IRELAND STREET, JOINING OLD MAIN ROAD (M27), TURN RIGHT N2, TURN LEFT
M41, TURN LEFT AT UMHLANGA ROCKS DRIVE, TURN LEFT AT RIDGE ROAD, INTO UMHLANGA ROCKS TAXI RANK AND RETURN VIA THE SAME ROUTE.
FROM NDWEDWE TAXI RANK PROCEED STRAIGHT ON P100, PASSING MAVELA, COTTONLANDS, CANELANDS, TURN RIGHT R102, JOINING M41, TURN
LEFT AT UMHLANGA ROCKS DRIVE, TURN LEFT AT RIDGE ROAD INTO UMHLANGA ROCKS TAXI RANK AND RETURN VIA THE SAME ROUTE.

12.12 2208U22206U220047642 - VERULAM TO UMFOLOSI FROM IRELAND STREET TAXI RANK, PROCEED TO ROBOT AT MOSS STREET, TURN RIGHT INTO MOSS STREET, AT FOURWAY STOP, TURN LEFT INTO RUSSOM STREET, TURN RIGHT INTO TODD STREET, BECOMING #88, TURN RIGHT F521, TURN LEFT INTO UMFOLOSI SETTLEMENT, ACCESS ROAD NEAR UMBLOTI RIVER BRIDGE, TURN AROUND AT THE SETTLEMENT AND RETURN TO VERLAM TAXI RANK ON THE SAME ROUTE, FROM IRELAND STREET TAXI RANK, PROCEED STRAIGHT, TURN RIGHT INTO TODD STREET, BECOMING #8, TURN RIGHT P521, TURN LEFT INTO UMFOLOSI SETTLEMENT, ACCESS (NEAR MDLOTI RIVER BRIDGE), TURN AROUND AT THE SETTLEMENT AND RETURN TO VERULAM TAXI RANK ON THE SAME ROUTE.

12.13 2206U22206U200047643 - VERULAM TO EMONA FROM IRELAND STREET, TURN RIGHT INTO MOSS STREET, AT FOURWAY STOP, TURN RIGHT AT SHALIMAR ROAD, TURN LEFT AT CEMETARY ROAD, TURN LEFT AT #100, TURN RIGHT D1653, TURN LEFT D865, TURN AROUND AT D864 AND RETURN TO VERULAM TAXI RANK ON THE SAME ROUTE. FROM IRELAND STREET TAXI RANK, PROCEED STRAIGHT UP TO BP GARAGE, TURN RIGHT INTO INANDA ROAD, TURN RIGHT R102, TURN LEFT AT P100, TURN RIGHT D1653, TURN LEFT D865, TURN AROUND AT D864 AND RETURN TO VERULAM TAXI RANK ON THE SAME ROUTE.

2206U22206RK00047646 - VERULAM TO PINETOWN
FROM IRELAND STREET TAXI RANK PROCEED STRAIGHT UP TO BP GARAGE, TURN RIGHT INTO INANDA ROAD, TURN LEFT R02, JOINING M41, TURN
LEFT R2 SOUTHBOUND, LEFT INTO INANDA ROAD / UMGENI ROAD, OFF-RAMP, STRAIGHT INTO UMGENI SERVICE ROAD, TURN RIGHT INTO UMGENI
ROAD (M19), TURN RIGHT INTO OLD MAIN ROAD, TURN LEFT INTO ANDERSON ROAD AND RANK, RETURN BACK TO VERULAM TAXI RANK ON THE
SAME ROUTE.



LGKZNG13-2022-JUN

REGION: ALL

Application Number: APP0141756 1)

Applicant: SS SIBEKO 3) ID NO 8505255830085

Association: ZAMUKULUNGISA-NDWEDWE TAXI OWNERS ASS.

5) Existing Licence Holder: TM SIBEKO

ID NO. 5901017070081

Gazette Number: LGKZNG13-2022-JUN 2)

Applicant Address: 4) LOT 2247 POTATO RD WATERLOO 4319

Existing Licence Holder Address: BOX 51 6)

JEPPESTOWN JOHANNESBURG GAUTENG 2001

Type of application: DECEASED TRANSFER AND NEW OPERATING LICENCE

Vehicle Type: MINIBUS TAXI 9)

Operating Licence Number: LKNKZN0145285

1 X 9-16 (SEATED) + 0 (STANDING) 10)

11) Region: GREATER NORTH

2206U22206U200047626 - VERULAM TO CANELANDS
FROM IRELAND STREET TAXI RANK, PROCEED TO ROBOT AT MOSS STREET, TURN RIGHT INTO MOSS STREET, AT THE FOPURWAY STOP, TURN RIGHT
INTO SHALIMAR ROAD, TURN LEFT INTO CEMETARY ROAD, LEFT P100, LEFT NEW GLASGLOW ROAD BECOMING LARSON ROAD, LEFT INTO DUIKER
ROAD, LEFT INTO NYALA ROAD, RIGHT INTO LARSON ROAD, BECOMING NEW GLASGLOW ROAD, LEFT P100, LEFT INTO STATION PARK ROAD, TURN AROUND, AND BACK TO P100 AND RETURN TO VERULAM TAXI RANK ON THE SAME ROUTE.

OH FROM IRELAND STREET TAXI RANK PROCEED TO BP GARAGE, TURN RIGHT INTO INANDA ROAD, AT ROBOT TURN RIGHT INTO R02, TURN LEFT INTO P100, TURN LEFT INTO NEW GLASGLOW ROAD BECOMING LARSON ROAD, TURN LEFT INTO DUIKER ROAD, TURN LEFT INTO NYALA ROAD, TURN RIGHT INTO LARSON ROAD BECOMING NEW GLASGLOW ROAD, TURN LEFT P100, TURN LEFT INTO PARK STATION ROAD, TURN AROUND ON STATION PARK ROAD BACK TO P100 AND RETURN TO VERULAM TAXI RANK ON THE SAME ROUTE.

2206U22206U200047627 - VERULAM - NDWEDWE MISSION

FROM IRELAND STREET TAXI RANK PROCEED TO ROBOT, TURN RIGHT INTO MOSS STREET, AT THE FOURWAY STOP TURN RIGHT INTO SHALIMAR ROAD, TURN LEFT AT CEMETARY ROAD, TURN LEFT AT #100, PASS CANELANDS, COTTONLANDS, NDWEDWE COURT, NDWEDWE TAXI RANK, TURN LEFT D1514, TURN AROUND AT D1570 AND RETURN TO VERLAM ON THE SAME ROUTE.

FROM IRELAND STREET TAXI RANK PROCEED TOWARDS BP GARAGE, TURN RIGHT INTO INANDA ROAD, TURN RIGHT INTO PI02, TURN LEFT AT PI00, PASS CANELANDS, COTTONLANDS, NDWEDWE COURT, NDWEDWE TAXI RANK, TURN LEFT DI514, TURN AROUND AT DI570, AND RETURN TO VERULAM TAXI RANK ON THE SAME ROUTE.

12.3 2206U22206LS00047628 - NDWEDWE TO DURBAN

> FROM NDWEDWE MISSION ON D1514, TURN RIGHT INTO P100, PROCEED STRAIGHT, PASS NDWEDWE TAXI RANK, NDWEDWE COURT, COTTONLANDS, CANELANDS, TURN RIGHT INTO CEMETARY ROAD BECOMING SHALIMAR ROAD, TURN LEFT, PASS MOSS STREET, TURN LEFT INTO IRELAND STREET, TURN AROUND AT THE RANK AND PROCEED STRAIGHT ON IRELAND STREET, TURN RIGHT INTO INANDA ROAD, TURN LEFT ROZ, JOINING MAI EITHER TURN AROUND AT THE RANK AND PROCEED STRAIGHT ON IRELAND STREET, TURN RIGHT INTO INANDA ROAD, TURN LEFT ROZ, JOINING MAI EITHER TURN LEFT INTO N2 SOUTHBOUND, LEFT NORTH COAST ROAD BECOMING UMGENI ROAD, TURN RIGHT LEOPOLD STREET, TURN LEFT GREY STREET, TURN RIGHT PRINCE EDWARD STREET AND RANK

> TORN NIGHT FINISCE EDWAID STREET, AND TAILS THE TAILS THE TORN NIGHT INTO ORDINANCE ROAD, TURN LEFT INTO GREY STREET, TURN RIGHT INTO PRINCE EDWARD STREET AND RANK3.2 FROM NDWEDWE MISSION ON D1514, TURN LEFT P100, PROCEED STRAIGHT TO NDWEDWE TAXI RANK, NDWEDWE COURT, COTTONLANDS, CANELANDS, TURN RIGHT INTO CEMETARY ROAD BECOMING SHALIMAR ROAD, TURN LEFT INTO MOSS STREET, TORN THE TAILS AND ADDRESS THE AND STREET, TORNING OF DIAMIN ROAD (M7). TURN LEFT INTO IRELAND STREET, TURN AROUND AT THE RANK AND PROCEED STRAIGHT ON IRELAND STREET, JOINING OLD MAIN ROAD (1927), RIGHT M4 AND FROM M4 SAME AS 3.1.

12.4

2206U22202H100047629 - VERULAM TO TONGAAT
FROM IRELAND STREET TAXI RANK PROCEED TO ROBOT AT MOSSS STREET, TURN RIGHT INTO MOSS STREET AT FOUR WAY STOP, TURN RIGHT INTO SHALIMAR BECOMING CEMETARY ROAD, TURN RIGHT INTO P100, TURN LEFT INTO R102, PROCEED TO TONGAAT, TURN LEFT TO MARKET LANE TO TONGAAT TAXI RANK AND RETURN VIA THE SAME ROUTE.
FROM IRELAND TAXI RANK PROCEED STRAIGHT UP TO BP GARAGE, TURN RIGHT INTO INANDA ROAD, AT THE ROBOT, TURN RIGHT INTO INCOME AND PROCEED TO TONGAAT, LEFT INTO MARKET LANE TO TONGAAT TAXI RANK AND RETURN VIA THE SAME ROUTE.

12.5

2206U222027Q10047630 - VERULAM TO STANGER
5.1. FROM IRELAND STREET TAXI RANK PROCEED TO ROBOTS AT MOSS STREET, TURN RIGHT INTO MOSS STREET AT FOUR WAY STOP, TURN RIGHT SHALIMAR ROAD, JOINING CEMETARY ROAD, TURN RIGHT INTO P100, TURN LEFT R102, TURN LEFT INTO CHIEF ALBERT LUTHULI STREET, TURN RIGHT INTO BALCOM STREET AND RANK AT MARKET PLAZA AND RETURN VIA THE SAME AS ABOVE 5.2.FROM IRELAND STREET TAXI RANK PROCEED TOWARDS BP GARAGE, TURN RIGHT INTO INANDA ROAD, TURN RIGHT R102, FROM R102 SAME AS 5.1.5.3.FROM IRELAND STREET TAXI RANK PROCEED STRAIGHT TOWARDS BP GARAGE, JOINING OLD MIAN ROAD (M27), TURN LEFT N2, TURN LEFT R74, TURN LEFT INTO KING GEORGE ROAD, TURN LEFT K/MARKET PLAZA RANK AND RETURN ON THE SAME ROUTE

12.6 2206U2239QWS00047632 - VERULAM TO HAZELMERE

220602239GWS00047632 - VEHULAM TO HAZELMEHE
FROM IRELAND STREET TAXI RANK PROCEED TO ROBOT AT MOSS STREET, TURN RIGHT INTO MOSS STREET, AT FOURWAY STOP, TURN RIGHT INTO
SHALIMAR ROAD, TURN LEFT INTO CEMETARY ROAD, TURN LEFT INTO PIO0, TURN LEFT INTO NEW GLASGOW ROAD BECOMING LARSON ROAD
(P530), JOINING P239, TURN AROUND AT THE DAM'S GATE AND RETURN TO VERULAM TAXI RANK ON THE SAME ROUTE.OR
FROM IRELAND STREET TAXI RANK PROCEED TO BP GARAGE, TURN RIGHT INTO INANDA ROAD, AT THE ROBOT TURN RIGHT INTO R02, TURN LEFT
INTO P100, TURN LEFT INTO NEW GLASGOW ROAD BECOMING LARSON ROAD (P530), JOINING P239, TURN AROUND AT THE DAM'S GATE AND RETURN
TO VERTIL WANT TO THE ROAD TO THE DAM'S GATE AND RETURN
TO VERTIL WANT TO THE ROAD TO THE DAM'S GATE AND RETURN
TO VERTIL WANT TO THE ROAD TO THE DAM'S GATE AND RETURN
TO VERTIL WANT TO THE ROAD TO THE DAM'S GATE AND RETURN
TO VERTIL WANT TO THE ROAD THE DAM'S GATE AND RETURN
TO VERTIL WANT TO THE ROAD TO THE DAM'S GATE AND RETURN
TO VERTIL WANT TO THE ROAD TO THE DAM'S GATE AND RETURN
TO VERTIL WANT TO THE ROAD TO THE DAM'S GATE AND RETURN
TO VERTIL WANT TO THE ROAD TO THE DAM'S GATE AND RETURN
TO VERTIL WANT TO THE ROAD TO THE DAM'S GATE AND RETURN
TO VERTIL WANT TO THE ROAD TO THE TOWN THE ROAD TO THE ROAD TO THE TOWN THE TOWN THE ROAD TO THE TOWN THE TOWN THE ROAD TO THE TOWN THE ROAD TO THE TOWN THE TOW

TO VERULAM TAXI RANK ON THE SAME ROUTE.

12.7

2206U22206U20047633 - VERULAM TO MORELAND
FROM IRELAND STREET TAXI RANK PROCEED TO ROBOT AT MOSS STREET, TURN RIGHT INTO MOSS STREET, AT FOUR WAY STOP, TURN RIGHT INTO
SHALIMAR ROAD JOINING CEMETARY ROAD, TURN RIGHT P100, STRAIGHT TO JOIN WICK STREET (P99), PASSING BARRS FLAT, UMDLOTI SCHOOL,
TURN AROUND AT D575 AND RETURN TO VERULAM TAXI RANK ON THE SAME ROUTE.
FROM IRELAND STREET TAXI RANK PROCEED STRAIGHT TO BP GARAGE, TURN RIGHT INTO INANDA ROAD, TURN RIGHT INTO MICK STREET (P99), PASSING BARRS FLAT, UMDLOTI SCHOOL, TURN AROUND AT 0575 AND RETURN TO VERULAM TAXI RANK ON THE SAME ROUTE.

12.8

2206U22206U220047635 - VERULAM TO COTTONLANDS
FROM IRELAND STREET TAXI RANK PROCEED TO THE ROBOT AT MOSS STREET, TURN RIGHT INTO MOSS STREET, AT FOUR WAY STOP TURN RIGHT
INTO SHALIMAR ROAD, TURN LEFT INTO CEMETARY ROAD, TURN LEFT P100, TURN LEFT L368 AND RETURN TO VERULAM TAXI RANK ON THE SAME
ROUTEFROM IRELAND STREET TAXI RANK PROCEED STRAIGHT TO BP GARAGE, TURN RIGHT INTO INANDA ROAD, TURN RIGHT RO2, TURN LEFT
P100, TURN LEFT L368 AND RETURN TO VERULAM TAXI RANK ON THE SAME ROUTE.

12.9

2206U22206U220047638 - VERULAM - RIVERVIEW
FROM IRELAND STREET TAXI RANK PROCEED TO ROBOT AT MOSS STREET, TURN RIGHT INTO MOSS STREET, TURN RIGHT INTO RUSSOM STREET,
JOINING MISSION ROAD, PASS UMHLOTI HEIGHTS, MISSION ROAD BECOMING ESTUARY DRIVE, TURN LEFT INTO RUSSOM STREET, TURN LEFT INTO RELAND STREET, AND RANK AT THE VERULAM TAXI RANK.



LGKZNG13-2022-JUN

REGION: ALL

2206U22206U200047639 - VERULAM TO NDWEDWE / INTAPHUKA / SMAMANE
FROM IRELAND STREET TAXI RANK PROCEED TO ROBOT AT MOSS STREET, TURN RIGHT INTO MOSS STREET, AT FOUR WAY STOP TURN RIGHT INTO
SHALIMAR ROAD, TURN LEFT INTO CEMETARY ROAD, TURN LEFT P100, TURN LEFT EITHER AT D1601, D1574 (ANOTHER LEFT AT D1600) AND D1600 TO
JOIN D1515, TURN RIGHT INTO P713, TURN LEFT P100, TURN AROUND AT THE NDWEDWE TAXI RANK ON P100, PROCEED ON P100 AND TURN RIGHT
INTO CEMETARY ROAD, JOINING SHALIMAR ROAD, TURN LEFT INTO MOSS STREET, TURN LEFT INTO IRELAND STREET AND RANK AT THE VERULAM
TAXI RANK.

FROM IRELAND STREET TAXI RANK PROCEED STRAIGHT UP TO BP GARAGE, TURN RIGHT INTO INANDA ROAD, TURN RIGHT RIO2, TURN LEFT P100, TURN LEFT EITHER AT D1601, D1574, ANOTHER LEFT AT D1600 AND D1600 TO JOIN D1515, TURN RIGHT P713, TURN AROUND AT THE NDWEDWE TAXI RANK ON P100, PROCEED ON P100 AND TURN RIGHT R102, TURN LEFT INTO INANDA ROAD, TURN LEFT INTO IRELAND STREET TAXI RANK AND RANK AT THE VERULAM TAXI RANK.

12.11

2206U22206U800047640 - NDWEDWE TO UMHLANGA ROCKS
FROM NDWEDWE TAXI RANK PROCEED STRAIGHT ON P100, PASSING MAVELA, COTTONLANDS, CANELANDS, TURN RIGHT CEMETARY ROAD, JOINING
SHALIMAR ROAD, TURN LEFT INTO MOSS STREET, TURN RIGHT INTO IRELAND STREET, JOINING OLD MAIN ROAD (NZ7), TURN RIGHT NZ, TURN LEFT
MH1, TURN LEFT AT UMHLANGA ROCKS DRIVE, TURN LEFT AT RIGER ROAD, INTO UMHLANGA ROCKS TAXI RANK AND RETURN VIA THE SAME ROUTE.
FROM NDWEDWE TAXI RANK PROCEED STRAIGHT ON P100, PASSING MAVELA, COTTONLANDS, CANELANDS, TURN RIGHT R102, JOINING M41, TURN LEFT AT UMHLANGA ROCKS DRIVE, TURN LEFT AT RIDGE ROAD INTO UMHLANGA ROCKS TAXI RANK AND RETURN VIA THE SAME ROUTE

12.12

2206U22206U20047642 - VERULAM TO UMFOLOSI
FROM IRELAND STREET TAXI RANK, PROCEED TO ROBOT AT MOSS STREET, TURN RIGHT INTO MOSS STREET, AT FOURWAY STOP, TURN LEFT INTO
RUSSOM STREET, TURN RIGHT INTO TODD STREET, BECOMING 198, TURN RIGHT 1921, TURN LEFT INTO UMFOLOSI SETTLEMENT, ACCESS ROAD
NEAR UMDLOTI RIVER BRIDGE, TURN AROUND AT THE SETTLEMENT AND RETURN TO VERLAM TAXI RANK ON THE SAME ROUTE. FROM IRELAND
STREET TAXI RANK, PROCEED STRAIGHT, TURN RIGHT INTO TODD STREET, BECOMING 198, TURN RIGHT P521, TURN LEFT INTO UMFOLOSI
SETTLEMENT, ACCESS (NEAR MOLOTI RIVER BRIDGE), TURN AROUND AT THE SETTLEMENT AND RETURN TO VERULAM TAXI RANK ON THE SAME

12.13 2206U22206U200047643 - VERULAM TO EMONA

22060222060200047643 - VEHULAM IO EMONA
FROM IRELAND STREET TAXI RANK, PROCEED TO ROBOT AT MOSS STREET, TURN RIGHT INTO MOSS STREET, AT FOURWAY STOP, TURN RIGHT AT
SHALIMAR ROAD, TURN LEFT AT CEMETARY ROAD, TURN LEFT AT ROO, TURN RIGHT D1653, TURN LEFT D865, TURN AROUND AT D864 AND RETURN
TO VERULAM TAXI RANK ON THE SAME ROUTE. FROM IRELAND STREET TAXI RANK, PROCEED STRAIGHT UP TO BP GARAGE, TURN RIGHT INTO
INANDA ROAD, TURN RIGHT R102, TURN LEFT AT P100, TURN RIGHT D1653, TURN LEFT D865, TURN AROUND AT D864 AND RETURN TO VERULAM TAXI RANK ON THE SAME ROUTE

12.14

2206U22206RK00047646 - VERULAM TO PINETOWN FROM IRELAND STREET TAXI RANK PROCEED STRAIGHT UP TO BP GARAGE, TURN RIGHT INTO INANDA ROAD, TURN LEFT R 02, JOINING M41, TURN LEFT N2 SOUTHBOUND, LEFT INTO INANDA ROAD / UMGENI ROAD, OFF-RAMP, STRAIGHT INTO UMGENI SERVICE ROAD, TURN RIGHT INTO UMGENI ROAD (M19), TURN RIGHT INTO OLD MAIN ROAD, TURN LEFT INTO ANDERSON ROAD AND RANK, RETURN BACK TO VERULAM TAXI RANK ON THE



LGKZNG13-2022-JUN

REGION: ALL

Applicant: LM NDLOVU 3) ID NO. 7211130342088

Association: ILLOVU ADAMS TAXI ASSOCIATION

Existing Licence Holder: NOT APPLICABLE 5)

ID NO. NOT APPLICABLE

Type of application: NEW OPERATING LICENCE

Vehicle Type: MIDIBUS Region: NINGIZMU 1

11)

Gazette Number: LGKZNG13-2022-JUN 2)

Applicant Address: 4) B 1524 ILLOVU T/SHIP P O AMANZIMTOTI DURBAN KWA-ZULU NATAL 4126

Existing Licence Holder Address: NOT APPLICABLE 6)

8) Operating Licence Number: NOTAVAILABLE

10) 1 X 21 (SEATED) + 0 (STANDING)

2209WC2206LS00053543 - ILLOVU TOWNSHIP TO DURBAN.

FROM APPROVED TAXI RANK SITUATED AT RAINBOW PARK ILLOVU TOWNSHIP SITUATED ALONG **R**03 PASS ILLOVU PROJECT MUNICIPALITY OFFICES TURN LEFT INTO ROAD 1045, AND TURN LEFT INTO ROAS. TURN RIGHT INTO D95(SHELENI ROAD), PASS OLD AGRICULTURAL OFFICES, TURN LEFT INTO M37 AND FIND MOSS KOLNIK ROAD ALONG THE SAME ROAD. TURN LEFT INTO M2 FREEWAY TURN LEFT INTO M4 (NORTH BOUND), TURN LEFT INTO MOORE ROAD TURN RIGHT INTO WARWICK AVENUE RIGHT INTO WEST STREET RIGHT INTO BROAD STREET AND RIGHT INTO SMITH STREET TURN RIGHT INTO RUSSEL STREET. TURN LEFT INTO ALEXANDRA STREET WHERE ADAMS TAXI RANK IS SITUATED AND RETURN.

(NO PICKING UP OF PASSENGERS ON WEST STREET)

2209WC2206LS00053549 - ILLOVO TOWNSHIP TO PROSPECTION

IZUDWUZZUBI SUUDISSA9 - ILLOVO TOWNSHIP TO PROSPECTION
FROM APPROVED TAXI RANK SITUATED AT RAINBOW PARK ILLOVU TOWNSHIP, ALONG 803 TURN LEFT INTO ROAD 10570 AND CROSS ILLOVU 7
(GRAVEL ROAD) AND TURN LEFT INTO ROAD10160 AND TURN RIGHT INTO R603 PASS KWA SHOZI STORE TURN RIGHT INTO M57, PASS SHALENI ROAD
(D995) PASS WOODHOUSE STORE INTO MOSS KOLNIK ROAD, CROSS N2 BRIDGE AND TURN LEFT INTO KINGSWAY ROAD, PASS KINGSWAY HOSPITAL
AND CROSS UMBONGITWINI RIVER AND FIND PROSPECTION ROAD PASS HOME AFFAIRS OFFICES ON THE LEFT HAND SIDE CROSS THE ROBOTS AT
THE CROSS SECTION OF JOINER ROAD AND PROSPECTION ROAD, TURN RIGHT INTO EAST THE AVE, PASS CALTEX GARAGE ON THE LEFT HAND SIDE
AND TURN RIGHT INTO JOINER ROAD SURROUNDING TOYOTA MANUFACTURING COUNTRY AND TURN LEFT INTO PROSPECTION ROAD AND TURN
RIGHT INTO AN APPROVED TAXI RANK NEAR HOME AFFAIRS OFFICES AND RETURN

2209WC2206QO00053548 - ILLOVO TOWNSHIP TO AMANZIMTOTI.
FROM APPROVED TAXI RANK AT RAINBOW PARK SITUATED ALONG 803 IN ILLOVU TOWNSHIP, TURN LEFT INTO ROAD10570 AND CROSS ILLOVO 7
ROAD AND TURN RIGHT INTO 10080 AND CONTINUE INTO ROAD 83803 AND UNNAMED GRAVEL ROAD AND TURN RIGHT INTO SEADONE ROAD PASS
BHEKULWANDLE RESERVE AND TURN LEFT INTO SCHOOL ROAD, CROSS NE FREEWAY BRIDGE AND LEFT INTO KINGSWAY ROAD AND TURN RIGHT
INTO AN APPROVED TAXI RANK IN AMANZIMTOTI NEAR RAILWAY STATION AND RETURN.

2209WC2209WC00053545 - ILLOVO TOWNSHIP - ISIPINGO 12.4

2209WC2209WC00053545 - ILLOVO TOWNSHIP - ISIPINGO
FROM ILLOVU TAXI RANK SITUATED AT RAINBOW PARK IN ILLOVU TOWNSHIP ALONG 1803, TURN LEFT INTO ROAD 10570 AND CROSS ILLOVU 7
(GRAVEL ROAD) AND TURN LEFT INTO 10163 AND TURN RIGHT INTO 1603 AND TURN RIGHT INTO 10080 AND TURN LEFT INTO 10070 AND TURN RIGHT
INTO M37, PASS SHELENI ROAD (D995) AND PASS WOODHOUSE STORE. TURN LEFT INTO MASON ROAD, TURN RIGHT INTO OLD SOUTH COAST ROAD,
PASS KWA MBONGWA STORES, CROSS UMBONGITWIN BRIDGE AND CROSS ROBOTS AND THE INTERSECTION OF 185 AND OLD SOUTH COAST
ROAD, CROSS THE ROBOTS AT PLAT DRIVE AND OLD SOUTH COAST ROAD AND TURN LEFT AT THE ROBOTS AT PARDY ROAD AND TURN RIGHT INTO HILLVIEW ROAD AND TURN LEFT INTO HILLVIEW PLACE WHERE AN APPROVED TAXI IS SITUATED AND RETURN.

2209WC2209WC00053550 - ILLOVO TOWNSHIP TO WINKLESPRUIT
FROM APPROVED TAXI RANK SITUATED AT RAINBOW PARK IN ILLOVU TOWNSHIP ALONG 1803 TURN LEFT INTO THE ROAD 10570 AND CROSS ILLOVU
7 (GRAVEL ROAD) AND TURN LEFT INTO ROAD10163 AND TURN RIGHT INTO R603 AND TURN RIGHT INTO 10080 AND TURN LEFT INTO R603, PASS AND TOWNSHIP MUNICIPALITY OFFICES ON THE RIGHT HAND SIDE, PASS ENGEN GARAGE ON THE RIGHT HAND SIDE, PASS WINKLESPRUIT TESTING GROUNDS ON THE LEFT HAND SIDE AND TURN RIGHT INTO KINGSWAY ROAD ON THE ROBOTS, AND TURN RIGHT INTO AN APPROVED TAXI RANK OPPOSITE PICK IN PAY SHOPPING CENTRE AND RETURN.

12.6 2209WC2209WC00053551 - ILLOVU TOWNSHIP TO UMBUMBULU



LGKZNG13-2022-JUN

REGION: ALL

Application Number: APP0141760 1) Applicant: LM NDLOVU 3)

ID NO. 7211130342088

Association: ILLOVU ADAMS TAXI ASSOCIATION

Existing Licence Holder: NOT APPLICABLE 5)

ID NO. NOT APPLICABLE

Type of application: NEW OPERATING LICENCE

Vehicle Type: MINIBUS Region: NINGIZMU 1

11)

Gazette Number: LGKZNG13-2022-JUN 2)

Applicant Address: 4) B 1524 ILLOVU T/SHIP P O AMANZIMTOTI DURBAN KWA-ZULU NATAL 4126

Existing Licence Holder Address: NOT APPLICABLE 6)

8) Operating Licence Number: NOTAVAILABLE

10) 1 X 15 (SEATED) + 0 (STANDING)

2209WC2206LS00053543 - ILLOVU TOWNSHIP TO DURBAN.

FROM APPROVED TAXI RANK SITUATED AT RAINBOW PARK ILLOVU TOWNSHIP SITUATED ALONG **R**03 PASS ILLOVU PROJECT MUNICIPALITY OFFICES TURN LEFT INTO ROAD 1045, AND TURN LEFT INTO ROAS. TURN RIGHT INTO D95(SHELENI ROAD), PASS OLD AGRICULTURAL OFFICES, TURN LEFT INTO M37 AND FIND MOSS KOLNIK ROAD ALONG THE SAME ROAD. TURN LEFT INTO M2 FREEWAY TURN LEFT INTO M4 (NORTH BOUND), TURN LEFT INTO MOORE ROAD TURN RIGHT INTO WARWICK AVENUE RIGHT INTO WEST STREET RIGHT INTO BROAD STREET AND RIGHT INTO SMITH STREET TURN RIGHT INTO RUSSEL STREET, TURN LEFT INTO ALEXANDRA STREET WHERE ADAMS TAXI RANK IS SITUATED AND RETURN.

(NO PICKING UP OF PASSENGERS ON WEST STREET)

2209WC2206LS00053549 - ILLOVO TOWNSHIP TO PROSPECTION

IZUDWUZZUBI SUUDISSA9 - ILLOVO TOWNSHIP TO PROSPECTION
FROM APPROVED TAXI RANK SITUATED AT RAINBOW PARK ILLOVU TOWNSHIP, ALONG 803 TURN LEFT INTO ROAD 10570 AND CROSS ILLOVU 7
(GRAVEL ROAD) AND TURN LEFT INTO ROAD10160 AND TURN RIGHT INTO R603 PASS KWA SHOZI STORE TURN RIGHT INTO M57, PASS SHALENI ROAD
(D995) PASS WOODHOUSE STORE INTO MOSS KOLNIK ROAD, CROSS N2 BRIDGE AND TURN LEFT INTO KINGSWAY ROAD, PASS KINGSWAY HOSPITAL
AND CROSS UMBONGITWINI RIVER AND FIND PROSPECTION ROAD PASS HOME AFFAIRS OFFICES ON THE LEFT HAND SIDE CROSS THE ROBOTS AT
THE CROSS SECTION OF JOINER ROAD AND PROSPECTION ROAD, TURN RIGHT INTO EAST THE AVE, PASS CALTEX GARAGE ON THE LEFT HAND SIDE
AND TURN RIGHT INTO JOINER ROAD SURROUNDING TOYOTA MANUFACTURING COUNTRY AND TURN LEFT INTO PROSPECTION ROAD AND TURN
RIGHT INTO AN APPROVED TAXI RANK NEAR HOME AFFAIRS OFFICES AND RETURN

2209WC2206QO00053548 - ILLOVO TOWNSHIP TO AMANZIMTOTI.
FROM APPROVED TAXI RANK AT RAINBOW PARK SITUATED ALONG 803 IN ILLOVU TOWNSHIP, TURN LEFT INTO ROAD10570 AND CROSS ILLOVO 7
ROAD AND TURN RIGHT INTO 10080 AND CONTINUE INTO ROAD 83803 AND UNNAMED GRAVEL ROAD AND TURN RIGHT INTO SEADONE ROAD PASS
BHEKULWANDLE RESERVE AND TURN LEFT INTO SCHOOL ROAD, CROSS NE FREEWAY BRIDGE AND LEFT INTO KINGSWAY ROAD AND TURN RIGHT
INTO AN APPROVED TAXI RANK IN AMANZIMTOTI NEAR RAILWAY STATION AND RETURN.

2209WC2209WC00053545 - ILLOVO TOWNSHIP - ISIPINGO 12.4

2209WC2209WC00053545 - ILLOVO TOWNSHIP - ISIPINGO
FROM ILLOVU TAXI RANK SITUATED AT RAINBOW PARK IN ILLOVU TOWNSHIP ALONG 1803, TURN LEFT INTO ROAD 10570 AND CROSS ILLOVU 7
(GRAVEL ROAD) AND TURN LEFT INTO 10163 AND TURN RIGHT INTO 1603 AND TURN RIGHT INTO 10080 AND TURN LEFT INTO 10070 AND TURN RIGHT
INTO M37, PASS SHELENI ROAD (D995) AND PASS WOODHOUSE STORE. TURN LEFT INTO MASON ROAD, TURN RIGHT INTO OLD SOUTH COAST ROAD,
PASS KWA MBONGWA STORES, CROSS UMBONGITWIN BRIDGE AND CROSS ROBOTS AND THE INTERSECTION OF 185 AND OLD SOUTH COAST
ROAD, CROSS THE ROBOTS AT PLAT DRIVE AND OLD SOUTH COAST ROAD AND TURN LEFT AT THE ROBOTS AT PARDY ROAD AND TURN RIGHT INTO HILLVÍEW ROAD AND TURN LEFT INTO HILLVIEW PLACE WHERE AN APPROVED TAXI IS SITUATED AND RETURN.

2209WC2209WC00053550 - ILLOVO TOWNSHIP TO WINKLESPRUIT
FROM APPROVED TAXI RANK SITUATED AT RAINBOW PARK IN ILLOVU TOWNSHIP ALONG 1803 TURN LEFT INTO THE ROAD 10570 AND CROSS ILLOVU
7 (GRAVEL ROAD) AND TURN LEFT INTO ROAD 10163 AND TURN RIGHT INTO R603 AND TURN RIGHT INTO 10080 AND TURN LEFT INTO P603, PASS
ILLOVU TOWNSHIP MUNICIPALITY OFFICES ON THE RIGHT HAND SIDE, PASS ENGEN GARAGE ON THE RIGHT HAND SIDE, PASS WINKLESPRUIT
TESTING GROUNDS ON THE LEFT HAND SIDE AND TURN RIGHT INTO KINGSWAY ROAD ON THE ROBOTS, AND TURN RIGHT INTO AN APPROVED TAXI
RANK OPPOSITE PICK 'N PAY SHOPPING CENTRE AND RETURN.

12.6 2209WC2209WC00053551 - ILLOVU TOWNSHIP TO UMBUMBULU



LGKZNG13-2022-JUN

REGION: ALL

Applicant: □ TANSNAT COACHLINES(PTY)LTD ID NO. 2001/011994/07
Association: NOT AVAILABLE 3)

Existing Licence Holder: NOT APPLICABLE **ID NO.** NOT APPLICABLE 5)

Type of application: NEW OPERATING LICENCE

Vehicle Type: BUS

11) Region: AMAJUBA

2) Gazette Number: LGKZNG13-2022-JUN

Applicant Address: 4) PRIVATE BAG X6628 NEWCASTLE 2940

Existing Licence Holder Address: NOT APPLICABLE 6)

Operating Licence Number: NOTAVAILABLE

1 X 36+ (SEATED) + 0 (STANDING) 10)

KZPRERC2825254 - FROM NO.05 GUTENBERG ROAD, NEWCASTLE TO PRE-ARRANGED PICK UP POINTS WITHIN THE PROVINCE OF KWAZULU/NATAL AND RETURN ONLY.

CONTINUES ON PAGE 258 OF BOOK 3

Printed by and obtainable from the Government Printer, Bosman Street, Private Bag X85, Pretoria, 0001. Contact Centre Tel: 012-748 6200. eMail: info.egazette@gpw.gov.za Publications: Tel: (012) 748 6053, 748 6061, 748 6065



Vol: 16

KwaZulu-Natal Province KwaZulu-Natal Province Isifundazwe saKwaZulu-Natali

Provincial Gazette • Provinsiale Koerant • Igazethi Yesifundazwe

(Registered at the post office as a newspaper) • (As 'n nuusblad by die poskantoor geregistreer) (Irejistiwee njengephephandaba eposihhovisi)

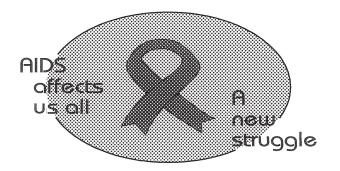
PIETERMARITZBURG

28 JULY 2022 28 JULIE 2022

3 JULIE 2022

Part 3 of 3

We all have the power to prevent AIDS



Prevention is the cure

AIDS HEWUNE

No: 2434

0800 012 322

DEPARTMENT OF HEALTH

N.B. The Government Printing Works will not be held responsible for the quality of "Hard Copies" or "Electronic Files" submitted for publication purposes







LGKZNG13-2022-JUN

REGION: ALL

Application Number: APP0141762 1)

Applicant: LM NDLOVU 3) ID NO. 7211130342088

Association: ILLOVU ADAMS TAXI ASSOCIATION

Existing Licence Holder: NOT APPLICABLE 5)

ID NO. NOT APPLICABLE

Type of application: NEW OPERATING LICENCE

Vehicle Type: MINIBUS

Region: NINGIZMU 1 11)

Gazette Number: LGKZNG13-2022-JUN 2)

Applicant Address: 4) B 1524 ILLOVU T/SHIP P O AMANZIMTOTI DURBAN KWA-ZULU NATAL 4126

Existing Licence Holder Address: NOT APPLICABLE 6)

8) Operating Licence Number: NOTAVAILABLE

10) 1 X 15 (SEATED) + 0 (STANDING)

2209WC2206LS00053543 - ILLOVU TOWNSHIP TO DURBAN.

FROM APPROVED TAXI RANK SITUATED AT RAINBOW PARK ILLOVU TOWNSHIP SITUATED ALONG **R**03 PASS ILLOVU PROJECT MUNICIPALITY OFFICES TURN LEFT INTO ROAD 1045, AND TURN LEFT INTO ROAS. TURN RIGHT INTO D95(SHELENI ROAD), PASS OLD AGRICULTURAL OFFICES, TURN LEFT INTO M37 AND FIND MOSS KOLNIK ROAD ALONG THE SAME ROAD. TURN LEFT INTO M2 FREEWAY TURN LEFT INTO M4 (NORTH BOUND), TURN LEFT INTO MOORE ROAD TURN RIGHT INTO WARWICK AVENUE RIGHT INTO WEST STREET RIGHT INTO BROAD STREET AND RIGHT INTO SMITH STREET TURN RIGHT INTO RUSSEL STREET, TURN LEFT INTO ALEXANDRA STREET WHERE ADAMS TAXI RANK IS SITUATED AND RETURN.

(NO PICKING UP OF PASSENGERS ON WEST STREET)

2209WC2206LS00053549 - ILLOVO TOWNSHIP TO PROSPECTION

IZUDWUZZUBI SUUDISSA9 - ILLOVO TOWNSHIP TO PROSPECTION
FROM APPROVED TAXI RANK SITUATED AT RAINBOW PARK ILLOVU TOWNSHIP, ALONG 803 TURN LEFT INTO ROAD 10570 AND CROSS ILLOVU 7
(GRAVEL ROAD) AND TURN LEFT INTO ROAD10160 AND TURN RIGHT INTO R603 PASS KWA SHOZI STORE TURN RIGHT INTO M57, PASS SHALENI ROAD
(D995) PASS WOODHOUSE STORE INTO MOSS KOLNIK ROAD, CROSS N2 BRIDGE AND TURN LEFT INTO KINGSWAY ROAD, PASS KINGSWAY HOSPITAL
AND CROSS UMBONGITWINI RIVER AND FIND PROSPECTION ROAD PASS HOME AFFAIRS OFFICES ON THE LEFT HAND SIDE CROSS THE ROBOTS AT
THE CROSS SECTION OF JOINER ROAD AND PROSPECTION ROAD, TURN RIGHT INTO EAST THE AVE, PASS CALTEX GARAGE ON THE LEFT HAND SIDE
AND TURN RIGHT INTO JOINER ROAD SURROUNDING TOYOTA MANUFACTURING COUNTRY AND TURN LEFT INTO PROSPECTION ROAD AND TURN
RIGHT INTO AN APPROVED TAXI RANK NEAR HOME AFFAIRS OFFICES AND RETURN

12.3

2209WC2206QO00053548 - ILLOVO TOWNSHIP TO AMANZIMTOTI.
FROM APPROVED TAXI RANK AT RAINBOW PARK SITUATED ALONG 803 IN ILLOVU TOWNSHIP, TURN LEFT INTO ROAD10570 AND CROSS ILLOVO 7
ROAD AND TURN RIGHT INTO 10080 AND CONTINUE INTO ROAD 83803 AND UNNAMED GRAVEL ROAD AND TURN RIGHT INTO SEADONE ROAD PASS
BHEKULWANDLE RESERVE AND TURN LEFT INTO SCHOOL ROAD, CROSS NE FREEWAY BRIDGE AND LEFT INTO KINGSWAY ROAD AND TURN RIGHT
INTO AN APPROVED TAXI RANK IN AMANZIMTOTI NEAR RAILWAY STATION AND RETURN.

2209WC2209WC00053545 - ILLOVO TOWNSHIP - ISIPINGO 12.4

2209WC2209WC00053545 - ILLOVO TOWNSHIP - ISIPINGO
FROM ILLOVU TAXI RANK SITUATED AT RAINBOW PARK IN ILLOVU TOWNSHIP ALONG 1803, TURN LEFT INTO ROAD 10570 AND CROSS ILLOVU 7
(GRAVEL ROAD) AND TURN LEFT INTO 10163 AND TURN RIGHT INTO 1603 AND TURN RIGHT INTO 10080 AND TURN LEFT INTO 10070 AND TURN RIGHT
INTO M37, PASS SHELENI ROAD (D995) AND PASS WOODHOUSE STORE. TURN LEFT INTO MASON ROAD, TURN RIGHT INTO 10.1 SOUTH COAST ROAD,
PASS KWA MBONGWA STORES, CROSS UMBONGITWIN BRIDGE AND CROSS ROBOTS AND THE INTERSECTION OF 1855 AND OLD SOUTH COAST
ROAD, CROSS THE ROBOTS AT PLAT DRIVE AND OLD SOUTH COAST ROAD AND TURN LEFT AT THE ROBOTS AT PARDY ROAD AND TURN RIGHT INTO HILLVÍEW ROAD AND TURN LEFT INTO HILLVIEW PLACE WHERE AN APPROVED TAXI IS SITUATED AND RETURN.

2209WC2209WC00053550 - ILLOVO TOWNSHIP TO WINKLESPRUIT
FROM APPROVED TAXI RANK SITUATED AT RAINBOW PARK IN ILLOVU TOWNSHIP ALONG 1803 TURN LEFT INTO THE ROAD 10570 AND CROSS ILLOVU
7 (GRAVEL ROAD) AND TURN LEFT INTO ROAD10163 AND TURN RIGHT INTO R603 AND TURN RIGHT INTO 10080 AND TURN LEFT INTO R603, PASS AND TOWNSHIP MUNICIPALITY OFFICES ON THE RIGHT HAND SIDE, PASS ENGEN GARAGE ON THE RIGHT HAND SIDE, PASS WINKLESPRUIT TESTING GROUNDS ON THE LEFT HAND SIDE AND TURN RIGHT INTO KINGSWAY ROAD ON THE ROBOTS, AND TURN RIGHT INTO AN APPROVED TAXI RANK OPPOSITE PICK IN PAY SHOPPING CENTRE AND RETURN.

12.6 2209WC2209WC00053551 - ILLOVU TOWNSHIP TO UMBUMBULU



LGKZNG13-2022-JUN **REGION: ALL**

1	Application	Number:	APP0141717
---	-------------	---------	------------

Applicant: □ TANSNAT COACHLINES(PTY)LTD ID NO. 2001/011994/07
Association: NOT AVAILABLE 3)

Existing Licence Holder: NOT APPLICABLE **ID NO.** NOT APPLICABLE 5)

Type of application: NEW OPERATING LICENCE

Vehicle Type: BUS

11) Region: AMAJUBA

2) Gazette Number: LGKZNG13-2022-JUN

Applicant Address: 4) PRIVATE BAG X6628 NEWCASTLE 2940

Existing Licence Holder Address: NOT APPLICABLE 6)

Operating Licence Number: NOTAVAILABLE

1 X 36+ (SEATED) + 0 (STANDING) 10)

KZPRERC2825254 - FROM NO.05 GUTENBERG ROAD, NEWCASTLE TO PRE-ARRANGED PICK UP POINTS WITHIN THE PROVINCE OF KWAZULU/NATAL AND RETURN ONLY.



LGKZNG13-2022-JUN

REGION: ALL

Application Number: APP0141764 1)

Applicant: LM NDLOVU 3) ID NO. 7211130342088

Association: ILLOVU ADAMS TAXI ASSOCIATION

Existing Licence Holder: NOT APPLICABLE 5)

ID NO. NOT APPLICABLE

Type of application: NEW OPERATING LICENCE

Vehicle Type: MINIBUS Region: NINGIZMU 1

11)

8) Operating Licence Number: NOTAVAILABLE

Existing Licence Holder Address: NOT APPLICABLE

Gazette Number: LGKZNG13-2022-JUN

10) 1 X 15 (SEATED) + 0 (STANDING)

Applicant Address:

DURBAN KWA-ZULU NATAL

4126

B 1524 ILLOVU T/SHIP P O AMANZIMTOTI

2209WC2206LS00053543 - ILLOVU TOWNSHIP TO DURBAN.

FROM APPROVED TAXI RANK SITUATED AT RAINBOW PARK ILLOVU TOWNSHIP SITUATED ALONG **R**03 PASS ILLOVU PROJECT MUNICIPALITY OFFICES TURN LEFT INTO ROAD 1045, AND TURN LEFT INTO ROAS. TURN RIGHT INTO D95(SHELENI ROAD), PASS OLD AGRICULTURAL OFFICES, TURN LEFT INTO M37 AND FIND MOSS KOLNIK ROAD ALONG THE SAME ROAD. TURN LEFT INTO M2 FREEWAY TURN LEFT INTO M4 (NORTH BOUND), TURN LEFT INTO MOORE ROAD TURN RIGHT INTO WARWICK AVENUE RIGHT INTO WEST STREET RIGHT INTO BROAD STREET AND RIGHT INTO SMITH STREET TURN RIGHT INTO RUSSEL STREET, TURN LEFT INTO ALEXANDRA STREET WHERE ADAMS TAXI RANK IS SITUATED AND RETURN.

2)

4)

6)

(NO PICKING UP OF PASSENGERS ON WEST STREET)

2209WC2206LS00053549 - ILLOVO TOWNSHIP TO PROSPECTION

IZUDWUZZUBI SUUDISSA9 - ILLOVO TOWNSHIP TO PROSPECTION
FROM APPROVED TAXI RANK SITUATED AT RAINBOW PARK ILLOVU TOWNSHIP, ALONG 803 TURN LEFT INTO ROAD 10570 AND CROSS ILLOVU 7
(GRAVEL ROAD) AND TURN LEFT INTO ROAD10160 AND TURN RIGHT INTO R603 PASS KWA SHOZI STORE TURN RIGHT INTO M57, PASS SHALENI ROAD
(D995) PASS WOODHOUSE STORE INTO MOSS KOLNIK ROAD, CROSS N2 BRIDGE AND TURN LEFT INTO KINGSWAY ROAD, PASS KINGSWAY HOSPITAL
AND CROSS UMBONGITWINI RIVER AND FIND PROSPECTION ROAD PASS HOME AFFAIRS OFFICES ON THE LEFT HAND SIDE CROSS THE ROBOTS AT
THE CROSS SECTION OF JOINER ROAD AND PROSPECTION ROAD, TURN RIGHT INTO EAST THE AVE, PASS CALTEX GARAGE ON THE LEFT HAND SIDE
AND TURN RIGHT INTO JOINER ROAD SURROUNDING TOYOTA MANUFACTURING COUNTRY AND TURN LEFT INTO PROSPECTION ROAD AND TURN
RIGHT INTO AN APPROVED TAXI RANK NEAR HOME AFFAIRS OFFICES AND RETURN

12.3

2209WC2206QO00053548 - ILLOVO TOWNSHIP TO AMANZIMTOTI.
FROM APPROVED TAXI RANK AT RAINBOW PARK SITUATED ALONG 803 IN ILLOVU TOWNSHIP, TURN LEFT INTO ROAD10570 AND CROSS ILLOVO 7
ROAD AND TURN RIGHT INTO 10080 AND CONTINUE INTO ROAD 83803 AND UNNAMED GRAVEL ROAD AND TURN RIGHT INTO SEADONE ROAD PASS
BHEKULWANDLE RESERVE AND TURN LEFT INTO SCHOOL ROAD, CROSS NE FREEWAY BRIDGE AND LEFT INTO KINGSWAY ROAD AND TURN RIGHT
INTO AN APPROVED TAXI RANK IN AMANZIMTOTI NEAR RAILWAY STATION AND RETURN.

2209WC2209WC00053545 - ILLOVO TOWNSHIP - ISIPINGO 12.4

2209WC2209WC00053545 - ILLOVO TOWNSHIP - ISIPINGO
FROM ILLOVU TAXI RANK SITUATED AT RAINBOW PARK IN ILLOVU TOWNSHIP ALONG 1803, TURN LEFT INTO ROAD 10570 AND CROSS ILLOVU 7
(GRAVEL ROAD) AND TURN LEFT INTO 10163 AND TURN RIGHT INTO 1603 AND TURN RIGHT INTO 10080 AND TURN LEFT INTO 10070 AND TURN RIGHT
INTO M37, PASS SHELENI ROAD (D995) AND PASS WOODHOUSE STORE. TURN LEFT INTO MASON ROAD, TURN RIGHT INTO OLD SOUTH COAST ROAD,
PASS KWA MBONGWA STORES, CROSS UMBONGITWIN BRIDGE AND CROSS ROBOTS AND THE INTERSECTION OF 185 AND OLD SOUTH COAST
ROAD, CROSS THE ROBOTS AT PLAT DRIVE AND OLD SOUTH COAST ROAD AND TURN LEFT AT THE ROBOTS AT PARDY ROAD AND TURN RIGHT INTO HILLVÍEW ROAD AND TURN LEFT INTO HILLVIEW PLACE WHERE AN APPROVED TAXI IS SITUATED AND RETURN.

2209WC2209WC00053550 - ILLOVO TOWNSHIP TO WINKLESPRUIT
FROM APPROVED TAXI RANK SITUATED AT RAINBOW PARK IN ILLOVU TOWNSHIP ALONG 1803 TURN LEFT INTO THE ROAD 10570 AND CROSS ILLOVU
7 (GRAVEL ROAD) AND TURN LEFT INTO ROAD10163 AND TURN RIGHT INTO R603 AND TURN RIGHT INTO 10080 AND TURN LEFT INTO R603, PASS AND TOWNSHIP MUNICIPALITY OFFICES ON THE RIGHT HAND SIDE, PASS ENGEN GARAGE ON THE RIGHT HAND SIDE, PASS WINKLESPRUIT TESTING GROUNDS ON THE LEFT HAND SIDE AND TURN RIGHT INTO KINGSWAY ROAD ON THE ROBOTS, AND TURN RIGHT INTO AN APPROVED TAXI RANK OPPOSITE PICK IN PAY SHOPPING CENTRE AND RETURN.

12.6 2209WC2209WC00053551 - ILLOVU TOWNSHIP TO UMBUMBULU



LGKZNG13-2022-JUN

REGION: ALL

Application Number: APP0141769 1)

Applicant: ZE HLATSHWAYO 3) ID NO. 5503030797086 Association: NOT AVAILABLE

Existing Licence Holder: NOT APPLICABLE ID NO. NOT APPLICABLE 5)

Type of application: NEW OPERATING LICENCE 7)

Vehicle Type: MINIBUS

11) Region: UTHUKELA

Gazette Number: LGKZNG13-2022-JUN 2)

Applicant Address: 4) A1339 QHINA STREET EZAKHENI 3381

Existing Licence Holder Address: NOT APPLICABLE 6)

Operating Licence Number: NOTAVAILABLE 8)

1 X 14 (SEATED) + 0 (STANDING) 10)

Region: UTHUKELA

KZPRERC2872490 - SCHOLARS AND THEIR PERSONAL EFFECTS:
A1339 QHINA STREET, EZAKHENI TO BHEKINTUTHUKO SECONDARY SCHOOL
FROM A1339 QHINA STREET, EZAKHENI, HEAD WEST ON OHINA STREET AND PICK UP NKOSINQIPHILE MAKHUBO (A337), BANDILE SIKHOSANA
(A1340) AND APHIWE MHLONGO (A1345) TORWARD LSINKWE STREET, TURN LEFT ONTO INGONYAMA STREET AND PICK UP NDUDUZO RADEBE
(A1129), TURN LEFT TO SHAKA STREET AND PICK UP PHILASANDE NDLOVU (A1096) AND NTANDO KUBHEKA (A1064), HEAD NORTHWEST TOWARD
DUBE STREET AND TURN LEFT THEN IMMEDIATELY TURN RIGHT ONTO IMPALA STREET, TURN RIGHT ONTO UMTHINI STREET AND PICK UP THABILE
HTATSHWAYO (A1015), HEAD SOUTHEAST ON UNTHINI STREET TOWARD INGONYAMA STREET AND TURN RIGHT ONTO NGONYAMA STREET, TURN
RIGHT ONTO INGWE STREET AND PICK UP LUTHANDO KUHMATO (A1234) AND SHABHLE KUBHEKA (A1248), HEAD NORTHEAST ON INGWE STREET, TURN
RIGHT ONTO INGWE STREET AND TURN LEFT ONTO INGONYAMA STREET, THEN IMMEDIATELY TURN RIGHT ONTO ISINKWE STREET, THEN
IMMEDIATELY TURN RIGHT ONTO ROLIHLAHLA DRIVE/RS3, TURN LEFT ONTO MALANDELA STREET AND TURN ONTO ISINKWE STREET, THEN
IMMEDIATELY TURN RIGHT ONTO ROLIHLAHLA DRIVE/RS3, TURN LEFT ONTO MALANDELA STREET AND TURN ONTO RIGHT ONTO MNGADI ROAD,
TURN LEFT ONTO MAPETLA STREET, IMMEDIATELY TURN LEFT ONTO INDONYA STREET AND PICK UP SIMPHIWE MTSHALI (23453), ANDILE HADEBE
(C23453) AND SIBAHLE CAVE (C23415) HEAD WEST ON INDONYA TOWARD MAPETLA STREET AND TURN CHOT OMAPETLA STREET, THEN
IMMEDIATELY TURN LEFT ONTO MNGADI ROAD, TURN LEFT THEN IMMEDIATELY TURN RIGHT ON TO MAPETLA STREET, THEN
IMMEDIATELY TURN LEFT ONTO MNGADI ROAD, TURN LEFT THEN IMMEDIATELY TURN RIGHT ON TO MAPETLA STREET, THEN
IMMEDIATELY TURN LEFT ONTO MNGADI ROAD, TURN LEFT THEN IMMEDIATELY TURN RIGHT ON TO MAPETLA STREET, THEN
IMMEDIATELY TURN LEFT ONTO MNGADI ROAD, TURN LEFT THEN IMMEDIATELY TURN RIGHT ON TO MAPETLA STREET, THEN
IMMEDIATELY TURN LEFT ONTO MNGADI STREET, TOWARD MSHOLOZI STREET AND TURN RIGHT ON TO MSHOLOZI STREET, TURN LEFT ONTO MNGADI STREET, TURN LEFT ONTO MNGADI STREET, TURN

3)



GAZETTE

REGION: ALL

LGKZNG13-2022-JUN

Application Number: APP0141776 1)

Applicant: RT MTAMBO ID NO 6906040854087

Association: MASIHAMBISANE BARA BUFFALO FLATS T.A

Existing Licence Holder: NOT APPLICABLE **ID NO.** NOT APPLICABLE 5)

Type of application: NEW OPERATING LICENCE 7)

- Vehicle Type: MINIBUS 9)
- 11) Region: AMAJUBA

- Gazette Number: LGKZNG13-2022-JUN 2)
- Applicant Address: 4) PO BOX 3204 NEWCASTLE 2940
- Existing Licence Holder Address: NOT APPLICABLE 6)

Operating Licence Number: LGKZN0103000077

1 X 15 (SEATED) + 0 (STANDING) 10)

2202BQ2202BQ00055680 - MDAKANE TO NEWCASTLE
FROM MDAKANE TAXI RANK JOIN ROAD P272, ANNADALE MINE, ROOI POINT FARM, SHARPSTONE LAKE, KALVLAKTE, MBABANE, EMOYENI,
NTENDEKA, HAALBOOM, JOIN P296 NINE MILES JOIN P283, CAVAN FARM, KWAMATHUKUZA JOIN N1 VIA EMMASOTSHENI ENTER ALLEN ST, TURN LEFT
KIRKLAND STREET, TURN RIGHT VOORTREKKER ST, TURN LEFT TERMINUS ST ENTER APPROVED NEWCASTLE TAXI RANK AND RETURN.

8)

- 2202BQ2100HB10055687 NEWCASTLE TO EMPANGENI FROM NEWCASTLE TAXI RANK PROCEED ACROOS TERMINUS STREET INTO VOORTREKKER STREET, TURN LEFT AT KIRKLAND STREET, TURN RIGHT AT ALLEN STREET PROCEED STRAIGHT VIA ARBOR PARK SURBURB, TURN LEFT N1 ROAD PROCEED STRAIGHT TURN RIGHT TO P483 ROAD, VIA BLAAUBOSCH OSIZWENI TO UTRECHT, TURN RIGHT AT UTRECHT ROAD INTERSECTION ENTER 184 ROAD PROCEED STRAIGHT, TURN LEFT AT BLOODRIVER ENTER 183 ROAD AND CROSS ROADS STRAIGHT VIA STILWATER BP GARAGE ON ROAD TO VRYHEID, TURN RIGHT ACROSS ROADS BEFORE ENTERING VRYHEID PROCEED ON R34 ROAD VIA VRYHEID. PROCEED STRAIGHT VIA ULUNDI, VIA MELMOTH, TURN LEFT AT ENKWALINI NDUNDULU AREA. PROCEED STRAIGHT ON R34 ENTER EMPANGENI TAXI RANK. RETURN SAME ROUTÉ TO NEWCASTLE.
- 2202BQ22068T10055703 NEWCASTLE TO PIETERMARITZBURG
 FROM NEWCASTLE APPROVED TAXI RANK PROCED ACROSS TERMINUS STREET, ENTER VOORTREKKER STREET, TURN LEFT TO KIRKLAND STREET
 TURN RIGHT ENTER ALLEN STREET, TURN LEFT TO N1, TURN LEFT TO HELPMEKKAR ROAD, TURN RIGHT TO PETERS ROAD THROUGH INDUSTRIAL,
 TURN RIGHT TO PETERS ROAD TURN RIGHT TO COLENSO ROAD, ROAD TURN RIGHT TO N5, TURN LEFT TO EAST STREET ENTER
 PIETERMARITZBURG APPROVED TAXI RANK. RETURN WITH THE SAME ROUTE TO NEWCASTLE. 12.3
- 12.4 2202BQ2202BQ00055682 - MDAKANE TO NEWCASTLE.

FROM MDAKANE APPROVED TAXI RANK JOIN P38 ROAD PICK AND DROP KILKEEL, MFUNDWENI, FAIBREEZE JOIN P296 JOKIS, SPRINGBOK, NAAS FARM, KWARAMLAN, MAFAHLAWANE, UBUHLEBOMZINYATHI, TOP RANK 1996, 42 COMPLEX OFFLOADING AND LOADING AT ALL POINTS, NINE MILES JOIN P483, CAVAN FARM PICK AND DROP PROCEED TO KWAMATHUKUZA TURN RIGHT ASIPHEPHE DRIVE. ENTER INDUSTRIAL AREA PASS IN JOIN ALBERT STREET, TURN LEFT KIRKLAND STREET, TURN RIGHT VOORTREKKER ST, TURN LEFT TERMINUS ST ENTER TAXI RANK AND RETURN TO SUTHERLAND ST, TURN LEFT YORK ST OR HOSPITAL ST AND TURN RIGHT ALLEN STREET. RESCTRICTIONS ? NO RESTRICTION TO AND FROM.

12.5 2202BQ2206LS10055685 - NEWCASTLE TO DURBAN.

FROM NEWCASTLE APPROVED TAXI RANK, PROCEED ACROSS TERMINUS ST, TURN RIGHT AT VOORTREKKER STREET, TURN LEFT TO KIRKLAND STREET, TURN RIGHT ENTER ALLEN STREET PROCEED STRAIGHT, TURN RIGHT TO N1, TURN LEFT TO HELPMEKKAR, TURN RIGHT TO PETERS ROAD TURN RIGHT COLENSO ROAD, TURN LEFT TO RIO3, TURN LEFT TO N3, PROCEED TO MOOIRIVER TOLLGATE, MARIANHILL TOLLGATE, VIA PINETOWN. TURN LEFT TO ALICE STREET TURN LEFT TO ALBERT ROAD, UMNGENI ROAD AND OSBORN ROAD. RETURN WITH THE SAME ROUTE TO NEWCASTLE.

2202BQ2207WL10055701 - NEWCSATLE TO PONGOLA

FROM NEWCASTLE TAXLBANK PROCEED STRAIGHT ACROSS TERMINUS STREET INTO VOORTBEKKER STREET. TURN LEET AT KIRKLAND STREET THOM NEW CASTLE TAXT ANALY PROCEED STRAIGHT ACROSS TEAMINUS THEET INTO VORTHER STREET, TURN LEFT AT KINCARD STREET TORN RIGHT AT ALLEN STREET (MAIN STREET) PROCEED STRAIGHT VIA ARBOR PARK SURBURB, TURN LEFT ENTER N1 ROAD, PROCEED STRAIGHT TURN RIGHT INTO R483 VIA OSIZWENI TO UTRECH, TURN RIGHT UTRECHT ROAD INTERSECTION ENTER R34 ROAD PROCEED STRAIGHT, TURN LEFT AT BLOODRIVER ROAD INTERSECTION ENTER R33 AND R34 PROCEED STRAIGHT AT STRAIGHT AT ROAD INTERSECTION ENTER R69 ROAD, LOUWSBURG, TURN LEFT AT ROAD INTERSECTION ENTER R66 REACHING VRYHEID PROCEED ON R34 VIA BHEKUZULU TOWNSHIP ENTER R69 ROAD, LOUWSBURG, TURN LEFT AT ROAD INTERSECTION ENTER R66 ROAD VIA MAGUDU, TURN LEFT ENTER N2 ROAD PROCEED STRAIGHT ENTER PONGÓLA TAXI RANK, RETURN SAME ROUTE TO NEWCASTLE

12.7 2202BQ2202DH10055702 - NEWCASTLE TO LADYSMITH

FROM NEWCASTLE APPROVED TAXI RANK PROCEED ACROSS TERMINUS STREET ENTER VOORTREKKER STREET, TURN LEFT AT KIRKLAND STREET, TURN RIGHT ENTER ALLEN STREET TURN RIGHT TO NI1 JOIN CRAWCHAW STREET, TURN LEFT ENTERLADYSMITH APPROVED TAXI RANK RETURN WITH THE SAME ROUTE TO NEWCASTLE.

2207B52202BQ00189217 - KWAMDAKANE TO NEWCASTLE

FROM MDAKANE APPROVED TAXI RANK JOIN P38 ROAD PICK AND DROP KILKEEL, MFUNDWENI, FAIBREEZE JOIN P296 JOKIS, SPRINGBOK, NAAS FARM, KWARAMLAN, MAFAHLAWANE, UBUHLEBOMZINYATHI, TOP RANK 1896, 42 COMPLEX OFFLOADING AND LOADING AT ALL POINTS, NINE MILES JOIN P483, CAVAN FARM PICK AND DROP PROCEED TO KWAMATHUKUZA TURN RIGHT ASIPHEPHE DRIVE, ENTER INDUSTRIAL AREA PASS MI JOIN ALBERT STREET, TURN LEFT KIRKLAND STREET, TURN RIGHT VOORTREKKER ST, TURN LEFT TERMINUS ST ENTER TAXI RANK AND RETURN TO SUTHERLAND ST, TURN LEFT YORK ST OR HOSPITAL ST AND TURN RIGHT ALLEN STREET. RESTRICTIONS: NO RESTRICTION TO AND FROM.

12.9 2207B52202BQ00189222 - MDAKANE TO NEWCASTLE.

FROM MDAKANE APPROVED TAXI RANK JOIN P38 ROAD PICK AND DROP KILKEEL, MFUNDWENI, FAIBREEZE JOIN P296 JOKIS, SPRINGBOK, NAAS FARM, KWARAMLAN, MAFAHLAWANE, UBUHLEBOMZINYATHI, TOP RANK 1296, 42 COMPLEX OFFLOADING AND LOADING AT ALL POINTS, NINE MILES JOIN P483, CAVAN FARM PICK AND DROP PROCEED TO KWA MATHUKUZA TURN RIGHT ASIPHEPHE DRIVE. ENTER INDUSTRIAL AREA PASS IN JOIN ALBERT STREET, TURN LEFT KIRKLAND STREET, TURN RIGHT VOORTREKKER ST, TURN LEFT TERMINUS ST ENTER TAXI RANK AND RETURN TO SUTHERLAND ST, TURN LEFT KIRKLAND STOREET, TURN AND TORN TORN TORN STORM STORM STORN STORM STORM

12.10 220BG82202BQ10192394 - MDAKANE TO NEWCASTLE

FROM MDAKANE TAXI RANK JOIN ROAD P272, ANNADALE MINE, ROOI POINT FARM, SHARPSTONE LAKE, KALVLAKTE, MBABANE, EMOYENI, NTENDEKA, HAALBOOM, JOIN P296 NINE MILES JOIN P283, CAVAN FARM, KWAMATHUKUZA JOIN N1 VIA EMMASOTSHENI ENTER ALLEN ST, TURN LEFT KIRKLAND STREET, TURN RIGHT VOORTHEKKER ST, TURN LEFT TERMINUS ST ENTER APPROVED NEWCASTLE TAXI RANK AND RETURN. RESTRICTION NO RESTRICTION TO AND FROM. OFFLOADING AND LOADING AT ALL POINTS.



LGKZNG13-2022-JUN

REGION: ALL

Applicant: □ TANSNAT COACHLINES(PTY)LTD ID NO. 2001/011994/07
Association: NOT AVAILABLE 3)

Existing Licence Holder: NOT APPLICABLE **ID NO.** NOT APPLICABLE 5)

Type of application: NEW OPERATING LICENCE

Vehicle Type: BUS 11) Region: AMAJUBA

2) Gazette Number: LGKZNG13-2022-JUN

Applicant Address: 4) PRIVATE BAG X6628 NEWCASTLE 2940

Existing Licence Holder Address: NOT APPLICABLE 6)

Operating Licence Number: NOTAVAILABLE

1 X 36+ (SEATED) + 0 (STANDING) 10)

KZPRERC2825254 - FROM NO.05 GUTENBERG ROAD, NEWCASTLE TO PRE-ARRANGED PICK UP POINTS WITHIN THE PROVINCE OF KWAZULU/NATAL AND RETURN ONLY.



LGKZNG13-2022-JUN

REGION: ALL

Applicant: □ TANSNAT COACHLINES(PTY)LTD ID NO. 2001/011994/07
Association: NOT AVAILABLE 3)

Existing Licence Holder: NOT APPLICABLE **ID NO.** NOT APPLICABLE 5)

Type of application: NEW OPERATING LICENCE

Vehicle Type: BUS 11) Region: AMAJUBA

2) Gazette Number: LGKZNG13-2022-JUN

Applicant Address: 4) PRIVATE BAG X6628 NEWCASTLE 2940

Existing Licence Holder Address: NOT APPLICABLE 6)

Operating Licence Number: NOTAVAILABLE

1 X 36+ (SEATED) + 0 (STANDING) 10)

KZPRERC2825254 - FROM NO.05 GUTENBERG ROAD, NEWCASTLE TO PRE-ARRANGED PICK UP POINTS WITHIN THE PROVINCE OF KWAZULU/NATAL AND RETURN ONLY.

Printed by and obtainable from the Government Printer, Bosman Street, Private Bag X85, Pretoria, 0001. Contact Centre Tel: 012-748 6200. eMail: info.egazette@gpw.gov.za Publications: Tel: (012) 748 6053, 748 6061, 748 6065